

Vol: 16

KwaZulu-Natal Province KwaZulu-Natal Provinsie Isifundazwe saKwaZulu-Natali

Provincial Gazette • Provinsiale Koerant • Igazethi Yesifundazwe

(Registered at the post office as a newspaper) • (As 'n nuusblad by die poskantoor geregistreer) (Irejistiwee njengephephandaba eposihhovisi)

PIETERMARITZBURG

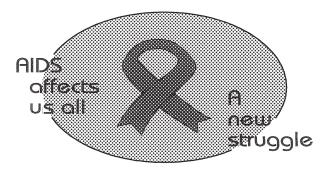
15 DECEMBER 2022 15 DESEMBER 2022

R 2022

No: 2488

Part 1 of 3

We all have the power to prevent AIDS



Prevention is the cure

AIDS HEWUNE

0800 012 322

DEPARTMENT OF HEALTH

N.B. The Government Printing Works will not be held responsible for the quality of "Hard Copies" or "Electronic Files" submitted for publication purposes





IMPORTANT NOTICE:

THE GOVERNMENT PRINTING WORKS WILL NOT BE HELD RESPONSIBLE FOR ANY ERRORS THAT MIGHT OCCUR DUE TO THE SUBMISSION OF INCOMPLETE / INCORRECT / ILLEGIBLE COPY.

No future queries will be handled in connection with the above.

Contents

No.		nzette No.	Page No.
	PROVINCIAL NOTICES • PROVINSIALE KENNISGEWINGS		
386	Local Government: Municipal Property Rates Act (6/2004): uMngeni Local Municipality: Resolution on levying property rates in terms of the Act	2488	3
387	National Environmental Management: Protected Areas Act (57/2003): Notice of intention to declare The Ora		
	Nature Reserve	2488	33
388	National Environmental Management: Protected Areas Act (57/2003): Notice of intention to declare The Ven		
	Africa Game Reserve	2488	34
389	Road Carrier Permits: KwaZulu-Natal	2488	35

Provincial Notices • Provinsiale Kennisgewings

PROVINCIAL NOTICE 386 OF 2022



RESOLUTION ON LEVYING PROPERTY RATES IN TERMS OF SECTION 14 OF THE LOCAL GOVERNMENT: MUNICIPAL PROPERTY RATES ACT, 2004. (ACT NO. 6 of 2004).

MUNICIPAL NOTICE NO: 12 OF 2022 UMNGENI LOCAL MUNICIPALITY

RESOLUTION LEVYING PROPERTY RATES FOR THE FINANCIAL YEAR 1 JULY 2022 TO 30 JUNE 2023

Notice is hereby given in terms of sections 14(1) and (2) of the Local Government: Municipal Property Rates Act, 2004; that the Council resolved by way of council resolution taken on 31 May 2022, to levy the rates on property reflected in the schedule below with effect from 1 July 2022.

uMn	geni Local Mu	nicipality - Use C	odes for 2022	/2023			
	Current Rate	Increment in Rate	Revised Rate				
Discription	Randage	increment in rate	Randage 2022/23				
	1,71%	-25%	1,283%				
Capital Exemption	R 130 000,00	R 0,08	0,01283				
PROPERTY CATEGORIES	Rating Use Code	Capital Exemption	Primary Rebate	Additonal Discount	Rate Randage/Tariff 2022/23 (Cents in R1-00)	Net Rate/Tariff 2022/23	Ratio to Residential
Category 1: Residential							
Rating Use Code							
Urban	A01	R 130 000,00	30%	2,5%	0,01283	0,00875	1,000
Rural	A02	R 130 000,00	30%	20%	0,01283	0,00718	0,821
Retirement Estates	A03	R 130 000,00	30%	20%	0,01283	0,00718	0,821
Old Age Homes	A04	R 130 000,00	30%	20%	0,01283	0,00718	0,821
Communal Property	A05	R 130 000,00	50%	0%	0,01283	0,00641	0,733
Category 2: Business & Commercial					•		
Rating Use Code							
Urban	B1	R -	20%		0,01283	0,01026	1,1722
Rural	B2	R -	30%		0,01283	0,00898	1,0256
Urban Tourism & Hospitality - Hotels, Lodges, Guest Houses, B & B's	В3	R -	20%		0,01283	0,01026	1,1722
Rural Tourism & Hospitality - Hotels, Lodges, Guest Houses, B & B's	B4	R -	40%		0,01283	0,00770	0,8791
Category 3: Vacant Land							
Rating Use Code							
Bulk Development Land - Urban	V01	R -	25%	0%	0,01283	0,00962	1,099
Bulk Development Land - Rural	V02	R -	25%	0%	0,01283	0,00962	1,099
Vacant Land - Residential - Urban	V03	R -	0%	0%	0,01283	0,01283	1,465
Vacant Land - Residential - Rural	V04	R -	20%	0%	0,01283	0,01026	1,172
Vacant Land - Business	V06	R -	10%	0%	0,01283	0,01154	1,319
Vacant land - Industrial	V07	R -	10%	0%	0,01283	0,01154	1,319
Vacant Land - Other V07 - V09							-

Category 4: Industrial							
Rating Use Code							
Urban	C01		10%	0%	0,01283	0,0115	1,3187
Rural	C02		10%	0%	0,01283	0,0115	1,3187
Category 5: Mining	M01		10%	0%	0,01283	0,0115	1,3187
Category 6: Agriculture	G01		82,5%	0%	0,01283	0,0022	0,2564
_ · · ·			,		, i	,	,
Category 7: Public Benefit Organisations	L01		82,5%	0%	0,01283	0,0022	0,2564
Category 8: Protected Areas	H01		100%	0%	0,01283	0,0000	0,0000
Category 9: Places of Worship	F01		100%	0%	0,01283	0,0000	0,0000
							·
Category 10: Public Service Infrastructure (PSI)	101		100%	0%	0,01283	0,0000	0,0000
Category 11: Public Service Purpose Properties	E01		82,5%	0%	0,01283	0,0022	0,2564
Category 12: Municipal Properties	К01		100%	0%	0,01283	0,0000	0,0000
Catagory 12: Multi Durmago, tura ay mayo land usas, yafay							
Category 13: Multi-Purpose - two or more land uses - refer categories					0,01283		0,0000

Full details of the Council resolution and rebates, reductions and exclusions specific to each category of owners of properties or owners of a specific category of properties as determined through criteria in the municipality's rates policy are available for inspection on the municipality's offices, website (www.umngeni.gov.za) and all public libraries.

NAME: MR. M. HLOBA

ACTING MUNICIPAL MANAGER

CNR OF DICK AND SOMMER STREET, HOWICK, 3290

TEL: 033 239 9200



UMNGENI MUNICIPALITY PROPERTY RATES BY-LAW

(uMngeni Local municipality), hereby, in terms of section 6 of the Local Government: Municipal Property Rates Act, 2004, has by way of **C**............ adopted the Municipality's Property Rates By-law set out hereunder.

PREAMBLE

WHEREAS section 229(1) of the Constitution requires a municipality to impose rates on property and surcharges on fees for the services provided by or on behalf of the municipality.

AND WHEREAS section 13 of the Municipal Systems Act read with section 162 of the Constitution require a municipality to promulgate municipal by-laws by publishing them in the gazette of the relevant province.

AND WHEREAS section 6 of the Local Government: Municipal Property Rates Act, 2004 requires a municipality to adopt by-laws to give effect to the implementation of its property rates policy; the by-laws may differentiate between the different categories of properties and different categories of owners of properties liable for the payment of rates;

NOW THEREFORE BE IT ENACTED by the Council of the uMngeni Local Municipality, as follows:

1. DEFINITIONS

In this by-law, any word or expression to which a meaning has been assigned in the Local Government: Municipal Property Rates Act, 2004 (Act No. 6 of 2004), shall bear the same meaning unless the context indicates otherwise.

'Municipality' means (uMngeni Local Municipality);

'Property Rates Act' means the Local Government: Municipal Property Rates Act, 2004 (Act No 6 of 2004);

'Rates Policy' means the policy on the levying of rates on ratable properties of the (uMngeni Local Municipality), contemplated in chapter 2 of the Municipal Property Rates Act.

2. OBJECTS

The object of this by-law is to give effect to the implementation of the Rates Policy as contemplated in section 6 of the Municipal Property Rates Act.

3. ADOPTION AND IMPLEMENTATION OF RATES POLICY

- 3.1. The Municipality shall adopt and implement its Rates Policy consistent with the Municipal Property Rates Act on the levying of rates on ratable property within the jurisdiction of the municipality; and
- **3.2.** The Municipality shall not be entitled to levy rates other than in terms of its Rates Policy.

4. CONTENTS OF A RATE POLICY

The Rates Policy shall, inter alia:

- 4.1. Apply to all rates levied by the Municipality pursuant to the adoption of its Annual Budget;
- 4.2. Comply with the requirements for:
 - 4.2.1. The adoption and contents of a rates policy specified in section 3 of the Act:
 - 4.2.2. The process of community participation specified in section 4 of the Act; and
 - 4.2.3. The annual review of a Rates Policy specified in section 5 of the Act.
- 4.3. Provide for principles, criteria and implementation measures that are consistent with the Municipal Property Rates Act for the levying of rates which the Council may adopt: and
- 4.4. Provide for enforcement mechanisms that are consistent with the Municipal Property Rates Act and the Local Government: Municipal Systems Act, 2000 (Act No. 32 of 2000).

5. ENFORCEMENT OF THE RATES POLICY

The Municipality's Rates Policy shall be enforced through the Credit Control and Debt Collection Policy and any further enforcement mechanisms stipulated in the Act and the Municipality's Rates Policy.

6. SHORT TITLE AND COMMENCEMENT

This By-law is called the Municipal Property Rates By-law, and takes effect on 1 July 2022.



MUNICIPAL NOTICE NO.13/2022

FINAL TARIFFS: 2022 / 2023 FINANCIAL YEAR

Notice is hereby given in terms of Section 75A (3) (b) of the Local Government: Municipal Systems Act (Act 32 of 2000), that uMngeni Municipal Council by Resolution taken on the 31 May 2022 resolved to amend the following tariffs as indicated:

1. Refuse Removal Tariffs

(a) Domestic Consumers Free up to total market value per property of R120 000.

Consumers/Ratepayers with property values in excess of

R120 000 will have a monthly charge of R81.99

(b) Commercial Consumers R153.09 per 120ℓ bin per month

(One collection per week)

(c) Government Institutions R136.09 per bin 120\ell per month

(One collection per week)

- (d) Sectional title complexes that collect and transport domestic refuse to the landfill site for disposal must make application in writing to the Municipal Manager in order to qualify for reduced refuse removal tariffs subject to all necessary criteria being met.
- (e) All businesses and owners of properties that are affected by COVID_19 should come forward and fill an application form to be granted an additional rebate of 20% this rebate reprieve shall only be for one month i.e.;
 - (i) The account of the customer must be fully paid.
 - (ii) The Municipality will reverse the interest only if the account of the customer is up to date or owes zero amount on the rates.

The above tariff excludes Vat.

2. <u>Electricity Tariffs</u>

1. Domestic High: Prepaid

Tariff Blocks	Current	Proposed
	c/kWh	c/kWh
Block 1 - (0-50 kWh)	125.843	135.243

Block 2 - (51-350kWh)	161.801	173.888
Block 3 - (351-600kWh)	218.592	235.306
Block 4 - (>600 kWh)	257.976	277.247

2. Domestic Low indigent: Prepaid

Tariff Blocks	Current	Proposed
	c/kWh	c/kWh
BLOCK 1 – (0-50 kWh)	125.843	135.243
Block 2 - (51-350kWh)	161.801	173.888
Block 3 - (351-600kWh)	218.592	235.306

Any domestic consumer in excess of 60 amps will attract the charge of R45,77 per amp per month

These tariffs are applicable in respect of all accounts rendered from 1 July 2021 irrespective of when meter readings were taken

3. Domestic High: Conventional 60A

Tariff Blocks	Current	Proposed
	c/kWh	c/kWh
Block 1 - (0 - 50 kWh)	125.946	135.354
Block 2 - (51 - 350 kWh)	157.882	169.676
Block 3 - (351 -600 kWh)	214.879	230.930
Block 4 - (> 600 kWh)	259.546	278.934
Basic Charge	198.688	213.530

4. Domestic High: Conventional Single Phase 80A

Tariff Blocks	Current	Proposed
	c/kWh	c/kWh
Block 1 - (0 - 50 kWh)	125.843	135.243
Block 2 - (51 - 350 kWh)	161.801	169.676
Block 3 - (351 -600 kWh)	227.708	230.930
Block 4 - (> 600 kWh)	268.152	278.934
Basic Charge	242.702	260.832

5. Domestic High: Conventional Three Phase 80A

Tariff Blocks	Current	Proposed
	c/kWh	c/kWh
Block 1 - (0 - 50 kWh)	125.843	135.243
Block 2 – (51 – 350 kWh)	161.801	169.676
Block 3 – (351 -600 kWh)	227.708	230.930
Block 4 - (> 600 kWh)	268.152	278.934
Basic Charge	482.458	518.498

COMMERCIAL TARIFFS

1. Commercial Prepaid

Tariff Charge	Current	PROPOSED
	c/kWh	c/kWh
Energy	269.665	289.801

2. Commercial Conventional: Business & General (Single Phase)

Tariff Charge	Current	PROPOSED
	c/kWh	c/kWh
Energy	216.071	232.212
Basic Charge	476.935	512.562

3. Commercial Conventional: Business & General (Three Phase)

Tariff Charge	Current	PROPOSED
	c/kWh	c/kWh
Energy	216.071	232.212
Basic Charge	36.818 per amp	

4. Industrial Low (Large Power Users)

Seasonal Industrial Low	Current	Proposed	
(kVA > 100)	R/month	R/month	
Basic Charge	2752.521	2958.134	

Demand Charge Low Season

Tariff Charge	Current	Proposed
	R/kVA/month	R/kVA/month
Notified demand	185.785	199.663
Actual Demand	18.025	19.371

Demand Charge High Season

Tariff Charge	Current	Proposed
	R/kVA/month	R/kVA/month
Notified demand	246.621	265.043
Actual Demand	19.549	21.009

Energy Charge

Tariff Charge	Current	Proposed
	c/kWh	c/kWh
Low Season	138.998	139,01
High Season	180.284	193.751

5. Industrial High (Large Power Users)

Seasonal Industrial High 11 KV	Current	Proposed
(kVA > 100)	R/month	R/month
Basic Charge	2669.947	2869.392

Demand Charge Low Season

Tariff Charge	Current	Proposed
	R/kVA/month	R/kVA/month
Notified demand	180.216	193.678
Actual Demand	17.486	18.792

Demand Charge High Season

Tariff Charge	Current	Proposed
	R/kVA/month	R/kVA/month
Notified demand	239.218	257.088
Actual Demand	18.953	20.369

Energy Charge

Tariff Charge	Current	Proposed
	c/kWh	c/kWh
Low Season	134.827	144.899
High Season	174.887	187.951

The above electricity tariffs are not yet approved by NERSA

3. <u>Deposits</u>

(a) Domestic Consumers:

Electricity R 2 367.21

(b) All Other Consumers:

Electricity: Minimum deposit of R 8 356.08 but will be

Based on 2 months consumption.

- (c) The municipality doesn't accept Bank Guarantee Cheque's but only accept cash or cheque deposited to municipal bank account.
- (d) The Average of three month consumptions will apply to all (LPU) Customers

4. Final Meter Reading Fees

(a) Domestic Consumers: R135.76 per reading on request

(b) All Other Consumers: R 263.79 per reading

5. <u>Testing of Meters</u>

(a) Domestic meters: R1868.79 per meter(b) Commercial meters: R 2936.66 per meter

The above tariff excludes Vat.

ELECTRICITY - STANDARD CONNECTIONS

Electricity: (Conventional & Prepaid) R9414.93 per connection.

Electricity: (Conversion to Pre-paid) R 980.40 per connection

Electricity: (Conventional & Prepaid) R 3200.00 to R3600.00 per connection

(The standard conversion tariff applies to indigent applicants only and the application must

Be made for a 20 amp circuit breaker or lower)

Domestic Circuit Breaker upgrades R1809.98 per change

Any other Circuit Breaker upgrades are at cost plus 10 %

ELECTRICITY - OTHER CONNECTIONS

All other electricity connections, beyond the above standard connection are at cost + 20%.

Conversion from conventional to prepaid above 20 amps is at cost + 20%.

All new electricity, water and sewerage connections are made to the boundary of the property and not the dwelling, depending on the technical considerations.

The above tariff excludes Vat.

8. Disconnection/Reconnection and Tamper Fees

Electricity: Disconnection/Reconnection fee R 583.39

Electricity:

 1st Offence
 R3770.79

 2nd Offence
 R5279.13

 3rd Offence
 Prosecution.

The above tariff excludes Vat.

9. <u>Library Membership Fees</u>

Adults R147.08 per annum Children (under 18) R92.72 per annum

The above tariff excludes Vat.

10. Clearance Certificates and Property Valuation Certificates & Objections

(a) Issuing of Clearance Certificates Manual R628.28 per certificate.Issuing of Clearance Certificates Electronic R 457.33 per certificate

- (a) Issuing of Property Valuation Certificates R 160.07 per certificate
- (c) Lodging of Objections: R371.62 per objection for Residential and Non-Residential Properties

R743.25 per objection for Agricultural Properties

Refundable if the objection is upheld

(d) Lodging of Appeals: R973.67 per appeal for all properties. Refundable is the appeal is upheld by the Valuations Appeals Board

The above tariff excludes Vat.

11. Building Plan Fees

Minor Works and Internal R226.25

Alterations not affecting the floor area.

New Buildings, erection or additions:

(a) For first 20m² R 146.32
 (b) For 21m² - 50² R244.33
 (c) For 51m² - 90m² R361.99

(d) For 91m² and above. R 1571.86 per 10m²

or part thereof save for a 50% reduction on bone fide farming structures utilized for farming purposes in

excess 91m².

(e) Approval in principle 30% of Building Plan Fee.

(f) Swimming Pools R331.82(g) Drainage charge R331.82(h) Petrol, Diesel & Gas R346.89

(i) Temporary Buildings R239.81 for each 50m² or

part thereof.

(j) Pre-cast Concrete Boundary walls
not adjacent to a road boundary
but exceeding 1,8 meters in height
shall require the submission of

an application with sketch plan.

R 223.81

(k) Pre-cast Concrete Boundary walls1/2% of the Value of the R162.88

adjacent to a road exceeding fence - Minimum

1,5 meters in height are subject

to the submission of application

forms and building plans.

(I) Hoarding Fees:

Deposit per frontage of 10m² or

part thereof R3092.03

Rental per frontage of 10m² or

part thereof R 143.30

(m) Encroachments

Balconies not used for living

purposes or business purposes. R 104.07 per 10m²

or part thereof.

Balconies 75% enclosed and

attached to business premises R251.88 per 10m²

and not used or part thereof

For business purposes.

Balconies used for licensed R1100.76 per 10m² business purposes. or part thereof.

Verandah's R 107.08 per annum

Servitudes and Reserves R170.43 per annum per 10m or part thereof.

12. Town Planning Fees

(a) Issuing of Zoning Certificate R 163.33

(b) Subdivision

- (1-5 Subs) R 9364.30 - (6-10 Subs) R 11215.39 - (Above 10 Subs) R 12739.81

(c) Consolidation

- (1-5 Subs) R9364.30 - (6-10 Subs) R 11215.39 - (Above 10 Subs) R 12739.81

(d) Special Consent	R 7021.60
(e) Rezoning	
- less than 1 ha	R7295.45
- 1 ha but less than 5 ha	R8166.54
- 5 ha but less than 10 ha	R 9473.19
- 10 ha and above	R 11542.05
(f) Extension of Scheme	R 7295.45
Development outside Scheme	
- 1 ha to 5 ha	R8166.54
- 6 ha to 10 ha	R 9473.19
- 10 ha and above	R 11542.05
(g) Alteration, Suspension and Removal of restrictive	
Conditions of title or conditions of establishment	R 7077.67
(h) Closure of Roads/Open Spaces	R 7948.77
(i) Amend, Phasing, or Cancellation of layouts	R 7404.33
(j) Extension of scheme	R 7404.33
(k) Appeal in all planning application's charge fee will be	e 70% of the original application fee.
(I) Combined application	
- Rezoning / subdivisions/ Consolidation/ concerned	R13828.68
(m) Enforcement	
(h) Other Fines:	
- Fines as per section 87 and 89 of uMngeni Sp	ecial
Planning and land use Management bylaws	As per court order

(n) Application for relaxation

- Section 89 Civil Penalties

f The above tariff excludes Vat.

13. Photocopies/Plotting Charges:

Copies made by scholars R 1,20 A4 Photocopy per page R 1,85 10 – 100% of value of illegal building Construction etc.

R 1886.40

R3.81

R80.03

A3 Photocopy per page	R 3.16
A1 G.I.S. print per page	R 6.31
A4 Plotting costs	R 13.93
A3 Plotting costs	R 45.59
A2 Plotting costs	R 68.96
A1 Plotting costs	R 122.41
A0 Plotting costs	R 249.22
AO+Plotting costs	R 267.42
CD Plotting costs	R 101.26
Digital Copies	R 58.15
Wide format Photocopying/plotting Charges	
A0 size	R48.45
A1 size	R35.64
A2 size	R20.03

The above tariff excludes Vat

14. Landfill Site Tariffs

A3 size

CD Plotting

14.	Lai	idilii Sile Tariris	
1.		The tariff for the disposal of refuse at the Curry's Post Landfill Site;-	
	a)	General domestic refuse, inert trade refuse, per 250kg or part thereof.	R56.71
	b)	Mixed refuse (garden, domestic, trade refuse, including builder's rubble)	R56.71
		per 250kg or part thereof.	
	c)	Industrial sludges, subject to agreement and approval by the Landfill	R244.51
		Manager per 250kg or part thereof.	
	d)	Builder's rubble and excavated material per 250kg or part thereof;	R18.50
	e)	Bulk food waste and condemned food per 250kg or part thereof;	R52.90
	f)	Garden refuse, per 250kg or part thereof;	R18.50
	g)	Finely divided excavated material with the maximum stone content of 10%	R8.52
		And maximum stone size of 100mm per 250kg or part thereof;	
	h)	Sawdust and wood waste, per 250kg or part thereof;	R86.40
	Pro	ovided that no charge shall be payable for the disposal of :-	
		i. Garden refuse by bona fide households where such refuse is conveyed	R0.00

Motor cars, trailers with a normal capacity not greater than 0.5 tonne and Light delivery vehicles with a normal capacity not greater than 1 tonne and Deposited in the garden refuse containers.

- Builder's rubble by bona fide householders and casual builders where such R0.00
 Rubble is conveyed in vehicles with a nominal capacity not greater than 1
 Tonne and deposited in the demarcated area on the Landfill site.
- iii. Garden refuse by bona fide householders where such refuse is conveyed R0.00In vehicles with a normal capacity not greater than 1 tonne and depositedIn the demarcated area on the Landfill site.
- iv. Soil, ash and sand which the Landfill Site Manager has agreed in advance R0.00Is suitable cover material, delivered in trucks of minimum 5 tonne capacity
- 2. Tariff for the voluntary weighing of vehicles (per vehicle). R45.87
- That parking of a vehicle, trailer or container be not more than 8 hours at the R518.63
 Curry's Post Landfill Site, or on the road reserve adjacent to the site for each 8
 Hour period (per unit).
- Building Rubble: deposit payable when submitting a building plan for approval R1743.77
 And refundable upon proof of disposal on the Landfill site.
- Illegal dumping: a collection and disposal fee per 1.75m3 container load for Refuse or rubble dumped on a road verge in front or next to a property.
- 6. Florescent tubes complete tubes to be deposited in specialised containers R112.28

 Located in the recycling area. Per 250kg or part thereof.

Building Plans & Signs Tariffs

TARIFFS 2020

Commercial Posters	Amount
1 x Stickers	R29.35 per post +R59.74 admin fee
13 x Stickers	R16.77 per post +R59.74 admin fee
10 x stickers	R16.77 per post +R59.74 admin fee
Awareness Posters	
Up to 1 x Posters	R14.73 +R59.74 admin fee
Route Markers x1	R15.15 +R59.74 admin fee
Election Posters x1	

NPO bodies with no Commercial Content/ logo &	R14.15 for x1 poster
Subject to the submission of the NPO Certificate.	
Flags & Banners – Special Events	R199.02 per banner +R179.73 admin fee
Advertising Trailer	R15026.25 per annum
Trailer Daily rate	R1311.00
Estate Agents Pointer Boards	R15026.25 pa +R179.73 admin fee
Details	Tariff fees
Onsite Advertising	
Less than 2m ²	R185.11
No illuminated	R53.36 per m ²

SERVICE STATION & RETAIL SHOPS	
Petrol station	R2065.47per annum +R59.91 admin fee
Banners for advertising	R80.57 per banner +R35.94 admin fee

15. Hall Hire Charges:

HOWICK WEST HALL

1. Profit-making / commercial functions such as Banquet, Theatre and the likes:

	TARIFFS
(a) MAIN HALL	
Charge per 5 hour session:	R 3050
Deposit:	R 3050
TOTAL	R6100

	TARIFFS
(b) Side Hall Charge per 5 hour session:	R 1600

Deposit:	R 2300
TOTAL	R 3900

	TARIFFS
© Main and Side Hall	R 3050
Charge per 5 hour session:	
Deposit:	R 3050
TOTAL:	R 6100

2. For activities relating to Elections:

	TARIFFS
(a) Main Hall Charge per 5 hour session:	R 3050
Deposit:	R 3050
TOTAL:	R6100

	TARIFFS
(b) Side Hall Charge per 5 hour session:	R 1600
Deposit:	R 2300
TOTAL	R3900
	TARIFFS
(c) Main and Side Hall	R3050
Charge per 5 hour session:	
Deposit:	R 3050
TOTAL:	R6100

3. Fundraising, sporting, religious, political and cultural, and education functions: Preparation Time R520 per session

	TARIFFS
(a) Main Hall Charge per 5 hour session:	R 1600
Deposit:	R 1600
TOTAL:	R 3200

	TARIFFS
(b) Side Hall	R 1000
Charge per hour session:	
Deposit:	R1000
TOTAL:	R2000

	TARIFFS
(c) Main and Side Hall	R 2300
Charge per 5 hour session:	
Deposit:	R 2300
TOTAL:	R 4600

4. Social functions such as Weddings, Receptions, Parties, Choir performance and the likes: Preparation Time R550 per session

	TARIFFS
(a) Main Hall Charge per 5 hour session:	R 2300
Deposit:	R 2300
TOTAL:	R 4600

	TARIFFS
(b) Side Hall Charge per 5 hour session:	R 1750
Deposit:	R 2200
TOTAL	R 3950

	TARIFFS
(c) Main and Side Hall	R 2550
Charge per 5 hour session:	
Deposit:	R 2550
TOTAL:	R 5100

HILTON HALL

1. Profit-making / commercial functions such as Banquets, Theatre and the likes: Preparation time R350 per session

	TARIFFS
(a) Main Hall Charge per 5 hour session:	R 2550
Deposit:	R 2550
TOTAL:	R 5100

	TARIFFS
(b) Verandah only Charge per 5 hour session:	R 2550

Deposit:	R 2550
TOTAL	R 5100

	TARIFFS
(c) Main Hall and Verandah Charge per 5 hour session	R 1750
Deposit:	R 2550
TOTAL:	R 4300

2. For activities relating to Elections:

	TARIFFS
(a) Main Hall	R 2300
Charge per 5 hour session:	R 2300
Deposit:	
TOTAL:	R 4600

	TARIFFS
(a) Verandah only Charge per 5 hour session:	R1750
Deposit:	R 2550
TOTAL:	R4300

	TARIFFS
© Main Hall and Verandah	R 3450
Charge per 5 hour session:	
Deposit:	R 3450
TOTAL:	R 6900

3. Fundraising, sporting, religious, political and cultural, and education functions: Preparations time R450 per session

	TARIFFS
(a) Main Hall Charge per 5 hour session:	R950
Deposit:	R950
TOTAL:	R 1900

	TARIFFS
(b) Verandah only Charge per 5 hour session:	R950
Deposit:	R950
TOTAL:	R 1900

	TARIFFS
(c) Main Hall and Verandah	R 1750
Charge per 5 hour session:	
Deposit:	R 1750
TOTAL:	R 3500

4. Social functions such as Weddings, Receptions, Parties, Choir Performances and the likes: Preparation time R 300 per session

	TARIFFS
(a) Main Hall Charge per 5 hour session:	R 2300
Deposit:	R 2300
TOTAL:	R 4600

	TARIFFS
(b) Verandah only Charge per 5 hour session:	R 1000
Deposit:	R 2300
TOTAL:	R 3300

	TARIFFS
(c) Main Hall and Verandah	R 2300
Charge per 5 hour session:	
Deposit:	R 2300
TOTAL:	R 4600

MPOPHOMENI HALL, ELIJAH HALL, MULTIPURPOSE AND YOUTH THEATRE

1. Profit-making / commercial functions such as Banquets, Theatre and the likes:

	TARIFFS
(a) Main Hall Charge per hour session:	R 1750
Deposit:	R 1750
TOTAL:	R 3500

2. For activities relating to elections:

	TARIFFS
(a) Main Hall Charge per 5 hour session:	R 1750

Deposit:	R 1750
TOTAL:	R3500

3. Fundraising, sporting, religious, political and cultural, and educational functions:

	TARIFFS
(a) Main Hall	R 1000
Charge per 5 hour session:	
Deposit:	R 1750
TOTAL:	R2750

4. Social functions such as Weddings, Receptions, Parties, Choir Performances and the likes: Preparation time R258.37 per session

	TARIFFS
(a) Main Hall Charge per 5 hour session:	R 1750
Deposit:	R 1750
TOTAL:	R 3500

HOWICK SOUTH HALL AND EMANDLENI HALL

1. Profit-making / commercial functions such as Banquets, Theatre and the likes:

	TARIFFS
(b) Main Hall Charge per 5 hour session:	R 1000
Deposit:	R1000
TOTAL:	R 2000

2. For activities relating to Elections: Preparation time R124.34 per session

	PROPOSED TARIFFS
(a) Main Hall Charge per 5 hour session:	R 900
Deposit:	R 900
TOTAL:	R 1800

3. Fundraising, sporting, religious, political and cultural, and educational functions: Preparation time R130 per session

	TARIFFS
(a) Main Hall Charge per 5 hour session:	R 900
Deposit:	R 900
TOTAL:	R1800

4. Social functions such as Weddings, Receptions, Parties, Choir Performances and the likes: Preparation time R259 per session

	TARIFFS
(a) Main Hall Charge per 5 hour session:	R 900
Deposit:	R 900
TOTAL:	R1800

KWA-MEVANA HALL AND CEDARA VILLAGE HALL

5. Profit-making / commercial functions such as Banquets, Theatre and the likes:

	TARIFFS
(b) Main Hall Charge per hour session:	R 1750
Deposit:	R 1750
TOTAL:	R 3500

6. For activities relating to elections:

	TARIFFS
(b) Main Hall Charge per 5 hour session:	R 1750
Deposit:	R 1750
TOTAL:	R 3500

7. Fundraising, sporting, religious, political and cultural, and educational functions:

	TARIFFS
(b) Main Hall	R 1000
Charge per 5 hour session	
Deposit:	R 1750
TOTAL:	R 2750

8. Social functions such as Weddings, Receptions, Parties, Choir Performances and the likes: Preparation time R324 per session

	TARIFFS
(c) Main Hall Charge per 5 hour session:	R 1750
Deposit:	R 1750
TOTAL:	R 3500

LIDGETON HALL

9. Profit-making / commercial functions such as Banquets, Theatre and the likes:

	TARIFFS
(c) Main Hall Charge per hour session:	R 1750
Deposit:	R 1750
TOTAL:	R 3500

10. For activities relating to elections:

	TARIFFS
(c) Main Hall Charge per 5 hour session:	R 1750
Deposit:	R 1750
TOTAL:	R 3500

11. Fundraising, sporting, religious, political and cultural, and educational functions:

	TARIFFS
(d) Main Hall Charge per 5 hour session	R 1000
Deposit:	R 1750
TOTAL:	R 2750

12. Social functions such as Weddings, Receptions, Parties, Choir Performances and the likes: Preparation time R323 per session

TARIFFS

(d) Main Hall	R 1750
Charge per 5 hour session:	
Deposit:	R 1750
TOTAL:	R 3500

13. Fees for the use of the Dorris Robbins Room at the Howick Library:

(a) Promotion of culture i.e. Book discussions, art evaluation or educational instruction Free

(b) Religious services and charitable institutions(c) Commercial undertakingsR 350 per sessionR 550 per session

These fees are per session. Morning session 8am to 12 noon and afternoon session 1pm to 5 pm

NOTE: (i) Functions of Provincial and National acclaimed artists are NOT covered on these tariffs as written requests will have to be made to the Municipality.

(ii) A cancellation fee of 15% of the hire charge will be applicable should the booking be cancelled one month before the event. Should a request for cancellation be received at any time 2 weeks prior to the date of the event, the hire charge or deposit will be forfeited.

16. Animal Pound Charges

(a) Transport of animal by LDV or Truck - R8.37 per Kilometer per animal

(b) Veterinary Services rendered - Cost plus 10%

(c) Pound Fees/Holding Fees - Large Animals e.g. Cattle R135.75 per day

- Small Animals e.g. Sheep R90.50 per day

(d) Administration Fee - R256.11 per animal

17. uMngeni Municipality Sports Complex

Field 1

Ad-hoc day Activities Deposit = R2450

Charge = R 400

Ad-hoc Night Activities Deposit = R 2450

Charge	=	R650 /hr	
Charge	_	K030 /11	1

Season Bookings Day Deposit = R 3950

Charge p/day = R 150

Season Booking Night Deposit = R3950 /Season

Charge p/night = R350 /hr

2. <u>Field 2</u>

Ad - hoc Day Deposit = R2450

Charge = R150

Ad-hoc Night Deposit = R2450

Charge = R 150

Season Booking Day Deposit = R 3950 /hr

/Season

Charge = R 100/Day

<u>Season Booking Night</u> Deposit = R 3950 /Season

Charge = R 150.00 /hr

3. <u>Indoor Centre</u>

Ad-hoc (Lights Day & Night Deposit = R 2450

Charge = R 250.00

Season Booking Deposit = R 3950

Charge = R 250.00

4. Bar and Restaurant

Electricity = As metered

Water = As metered

Lease = As per Bid

Deposit = R 12268.63 /year

Maintenance = Clean entire grand stand facility

Admin responsibility = Report to Municipality on users monthly

5. Gym

Electricity = As metered

Water = As metered

Lease = As per Bid

Deposit = R 12820.71 /year

Maintenance = Clean entire Indoor Centre

Admin Responsibilities = Report to Municipality on users monthly

18. Ranking and Transport Permit Fees

1.1 Minibus Taxi

R 360.40 per annum plus R66.74 Application fee non refundable

1.2 Buses (GVM greater than 3500kg)

R200.22 per annum plus R66.74 application non refundable

1.3 Metered Taxi (Less than 5 seats)

R200.22 per annum plus R66.74 application fee non refundable

1.4 Tour and Transport Vehicles

R333.72 per annum plus R66.74 application fee non refundable

1.5 Scholar Transport Vehicles

R 333.72 per annum plus R66.74 application non refundable

1.6 Lost and Renewal

50% of initial fee plus R66.74 application fee non refundable

1.7 Replacement permit R400.54

19. Cemetery Tariffs

Resident

- i. Opening Grave for exhumation R1160 (incl 15% VAT)
- ii. Internment of ashes R1160 (incl. 15% VAT)
- iii. Opening of single grave for internment:

- a. to depth of 1,85m (adult/child under 12months, incl. stillborn)R1090 (incl 15% VAT)
- iv. b.to depth of more than 1,85m, for each additional 300mm R105(incl 15% VAT)
- v. Purchase of single grave plots in perpetuity/reserved R2222 (incl 15% VAT)
- vi. Permission to erect memorial R210 (incl. 15% VAT)
- vii. An additional R250 (incl 15% VAT) is payable for burials taking place between 16h00 on one day through to 9h00 the following day over weekends and holidays.

All charges are payable in advance.

Non-Resident

(As per numbering above - all tariffs incl of 15% VAT).

- I. R1760
- II. R1760
- III. R1760
- IV. R105
- V. R2550
- VI. R420

This should apply to all Cemeteries: Valley of Rest, Lions River, Currys Post, Mpophomeni, Hilton Garden of Remembrance, Miller Street - memorial wall only as all other reserved graves have been paid for and there are no other burial sites, similarly for Prospect Road Cemetery.

Interest on all arrear accounts will be charged at the rate of 1% per month and any part of a month shall be considered as a full month.

The date on which this notice will be first displayed on the municipal notice board is 01 July 2022.

These tariffs will come into operation on 1 July 2022.

Municipal Manager

P O Box 5

HOWICK

3290



ASSESSMENT OF GENERAL RATES FOR 2022/ 2023

MUNICIPAL NOTICE NO: 12/2022

ASSESSMENT OF GENERAL RATES FOR 2022/ 2023

Notice is hereby given in terms of Section 14 of the Local Government: Municipal Property Rates Act No 6 of 2004, that by Resolution taken 31 May 2022 the Council of uMngeni Municipality has resolved to determine the rates payable on all ratable property within the area of uMngeni Municipality for the financial year 1 July 2022 to 30 June 2023 at 1.283 cents in the rand on the market value of the property as stated in the valuation roll.

All rebates and exemptions are contained in the Rates Policy and may in certain instances be applied to the rate as assessed above.

General:

- 1. Rates will be payable monthly in twelve (12) equal installments with the first installment payable on 31 July 2022 and the last installment payable on the 30 June 2023.
- 2. The date on which the determination of rates came into operation is 01 July 2022.
- 3. Any rates remaining unpaid for a period longer than 3 months will be subject to legal action to be instituted to recover the arrear amount.
- 4. Any rates that are not paid on the due date will be subject to interest at the rate of 1% per month or part thereof.
- 5. The date on which the notice was first displayed on the Municipal Notice Board is 01 July 2022.
- 6. This notice is also available on uMngeni Municipality's website www.umngeni.gov.za
- 7. Pensioner and disability rebate will be granted to qualifying persons whose income doesn't exceed R 13 000 per month (Pensioners will apply for rebate for the rate Policy)
- 8. The municipality will grant 1% discount on early payment to all customers
- 9. A collection of 0% will be raised on the amount outstanding on 28 February 2023

MUNICIPAL MANAGER PO BOX 5 HOWICK 3290

PROVINCIAL NOTICE 387 OF 2022

KWAZULU-NATAL DEPARTMENT OF ECONOMIC DEVELOPMENT, TOURISM AND ENVIRONMENTAL AFFAIRS

CONSULTATION PROCESS IN TERMS OF SECTION 33(1) OF THE NATIONAL ENVIRONMENTAL MANAGEMENT: PROTECTED AREAS ACT, 2003 – NOTICE OF INTENTION TO DECLARE THE ORA NATURE RESERVE

- I, Siboniso Armstrong Duma, in my capacity as Member of the KwaZulu-Natal Executive Council for Economic Development, Tourism and Environmental Affairs, and in terms of section 33(1) of the National Environmental Management: Protected Areas Act, 2003 (Act No. 57 of 2003) hereby
 - (1) give notice of my intention to declare the properties described in the Schedule hereunder, as a Nature Reserve as contemplated in terms of section 23(1) of the National Environmental Management: Protected Areas Act, 2003, to be named the Ora Nature Reserve; and
 - (2) invite members of the public to submit written representations on, or objections to, the proposed declaration of the above-mentioned Ora Nature Reserve, as well as any comments on the draft Management Plan of the Ora Nature Reserve, within 60 days of the publication of this notice: Provided that
 - (a) the Draft Management Plan may be viewed at the Offices of Ezemvelo KZN Wildlife at Queen Elizabeth Park, Pietermaritzburg, 3201, or on http://www.kznwildlife.com/stewardship.html; and
 - (b) written submissions must be lodged:
 - (i) in HARD COPY to The MEC for Economic Development, Tourism and Environmental Affairs, 270 Jabu Ndlovu Street, Pietermaritzburg, 3201, For Attention: The Chief Directorate: Environmental Management; or

(ii) in PDF Format via e-mail to: biodiversitydeclarations@kznedtea.gov.za.

Given under my hand at MB on this Of day of NOVEMBER 20 22

MR. S.A. DUMA, MPL

Member of the KwaZulu-Natal Executive Council responsible for Environmental Affairs

SCHEDULE

Name: Ora Nature Reserve

Protected area type: Nature Reserve

The following properties are proposed to be declared as the Ora Nature Reserve -

- 1. The Remainder of the farm Essenwood 8958, located in the registration division GS of the province of KwaZulu-Natal, in extent 449,7073 (Four Hundred and Forty Nine comma Seven Zero Seven Three) hectares, held under Deed of Transfer No. T38316/2006.
- 2. The Remainder of the farm Slope 9761, located in the registration division GS of the province of KwaZulu-Natal, in extent 263,0838 (Two Hundred and Sixty Three comma Zero Eight Three Eight) hectares, held under Deed of Transfer No. T38316/2006.
- 3. Portion 1 of the farm Solace 9831, located in the registration division GS of the province of KwaZulu-Natal, in extent 72,5349 (Seventy Two comma Five Three Four Nine) hectares, held under Deed of Transfer No. T38316/2006.

PROVINCIAL NOTICE 388 OF 2022

KWAZULU-NATAL DEPARTMENT OF ECONOMIC DEVELOPMENT, TOURISM AND ENVIRONMENTAL AFFAIRS

CONSULTATION PROCESS IN TERMS OF SECTION 33(1) OF THE NATIONAL ENVIRONMENTAL MANAGEMENT: PROTECTED AREAS ACT, 2003 – NOTICE OF INTENTION TO DECLARE THE VEN AFRICA GAME RESERVE

- I, Siboniso Armstrong Duma, in my capacity as Member of the KwaZulu-Natal Executive Council for Economic Development, Tourism and Environmental Affairs, and in terms of section 33(1) of the National Environmental Management: Protected Areas Act, 2003 (Act No. 57 of 2003) hereby
 - (1) give notice of my intention to declare the properties described in the Schedule hereunder, as a Nature Reserve as contemplated in terms of section 23(1) of the National Environmental Management: Protected Areas Act, 2003, to be named the Ven Africa Game Reserve; and
 - (2) invite members of the public to submit written representations on, or objections to, the proposed declaration of the above-mentioned Ven Africa Game Reserve, as well as any comments on the draft Management Plan of the Ven Africa Game Reserve, within 60 days of the publication of this notice: Provided that
 - (a) the Draft Management Plan may be viewed at the Offices of Ezemvelo KZN Wildlife at Queen Elizabeth Park, Pietermaritzburg, 3201, or on http://www.kznwildlife.com/stewardship.html; and
 - (b) written submissions must be lodged:
 - (i) in HARD COPY to The MEC for Economic Development, Tourism and Environmental Affairs, 270 Jabu Ndlovu Street, Pietermaritzburg, 3201, For Attention: The Chief Directorate: Environmental Management; or
 - (ii) in PDF Format via e-mail to: biodiversitydeclarations@kznedtea.gov.za.

Given under my hand at PMB	on this Of day of	NOUSMER	20_20
A 65			

MR. S.A. DUMA, MPL

Member of the KwaZulu-Natal Executive Council responsible for Environmental Affairs

SCHEDULE

Name: Ven Africa Game Reserve Protected area type: Nature Reserve

The following properties are proposed to be declared as the Ven Africa Game Reserve -

- a. The Remainder of The Farm Berg & Dal No. 670, located in the Registration Division HU of the Province of KwaZulu-Natal, in extent 953,8497 (Nine Hundred and Fifty Three comma Eight Four Nine Seven) hectares, held under Deed of Transfer No. T15663/1973).
- b. Portion 1 of the Farm Berg & Dal No. 670, located in the Registration Division HU of the Province of KwaZulu-Natal, in extent 476,9299 (Four Hundred and Seventy Six comma Nine Two Nine Nine) hectares, held under Deed of Transfer No. T15663/1973.
- c. The Remainder of the Farm Uitkomst No. 596, located in the Registration Division HU of the Province of KwaZulu-Natal, in extent 1553,6434 (One Thousand Five Hundred and Fifty Three comma Six Four Three Four) hectares, held under Deed of Transfer No. T15663/1973.
- d. The Remainder of the Farm Langverwacht No. 190, located in the Registration Division HU of the Province of KwaZulu-Natal, in extent 1517,9175 (One Thousand Five Hundred and Seventeen comma Nine One Seven Five) hectares, held under Deed of Transfer No. T15663/1973.
- e. The Remainder of the Farm Welverdiend No. 610, located in the Registration Division HU of the Province of KwaZulu-Natal, in extent 1455,6233 (One Thousand Four Hundred and Fifty Five comma Six Two Three Three) hectares, held under Deed of Transfer No. T15663/1973.
- f. Portion 1 of the Farm Vergelegen No. 639, located in the Registration Division HU of the Province of KwaZulu-Natal, in extent 34,2613 (Thirty Four comma Two Six One Three) hectares, held under Deed of Transfer No. T15663/1973.

PROVINCIAL NOTICE 389 OF 2022



GAZETTE

REGION: ALL

LGKZNG33-2022-NOV

Application Number: APP0088872 1)

Applicant: P VILAKAZI 3) ID NO. 3701012704086

Association: ST WENDOLINS KLAARWATER TAXLOWNERS ASS

Existing Licence Holder: V VILAKAZI 5)

ID NO. 4001065370086

Gazette Number: LGKZNG33-2022-NOV 2)

Applicant Address: 4) 19104 LUGANDA ROAD MARIANHILI 3610

Existing Licence Holder Address: 6)

12 OAK EVENUE WYEBANK KWAZULU-NATAL KWA-ZULU NATAL 3610

Type of application: DECEASED TRANSFER AND NEW OPERATING LICENCE 7)

Vehicle Type: MINIBUS TAXI 91 Region: DURBAN WEST

11)

8) Operating Licence Number: LKNKZN0124451

1 X 9-16 (SEATED) + 0 (STANDING) 10)

12.1 2206R621004R00048150 - ST WENDOLINS TO DURBAN

> 2.1 FROM APPROVED TAXI RANK IN ST WENDOLINS, TURN RIGHT INTO M1 (RICHMOND ROAD) TURN RIGHT INTO N3 TURN LEFT INTO OLD DUCHT ROAD, TURN RIGHT INTO MARKET ROAD, RIGHT INTO SERVICE ROAD BEHIND ENGLISH MARKET, RIGHT INTO WARWICK AVENUE RANK NO.107 AND ROAD, TU RETURN.

> 2.2 FROM ST WENDOLINS TAXI RANK ALONG KLAARWATER ROAD TO KLAARWATER, TURN LEFT INTO M1 (RICHMOND ROAD) TURN RIGHT INTO N3 TURN LEFT INTO OLD DUTCH ROAD, JOINING ALICE STREET TURN RIGHT INTO SOLDIERS WAY, RIGHT INTO PINE STREET, TURN RIGHT INTO RUSSEL STREET, TURN LEFT INTO LEOPOLD STREET, LEFT MARKET ROAD, RIGHT SERVICE ROAD TO ENGLISH MARKET, RIGHT INTO WARWICK AVENUE RANK NO.107 AND BACK TO KLAARWATER AND ST WENDOLINS TAXI RANK.

> 2.3 FROM ST WENDOLINS TAXI RANK ALONG KLAARWATER ROAD, DERMAT ROAD TO LUGANDA, TURN LEFT INTO INTAKE ROAD, TURN LEFT M1 TURN RIGHT INTO N3, TURN LEFT INTO OLD DUTCH ROAD, RIGHT MARKET ROAD, RIGHT SERVICE ROAD BEHIND ENGLISH MARKET, TURN LEFT INTO WARWICK PLACE PROCEED TO TAXI RANK NO.107 AND BACK TO LUGANDA AND ST WENDOLINS TAXI RANK.

2.4 FROM ST WENDOLINS TAXI RANK TO WELBEDATCH WEST INTO DERMAT ROAD TO LUGANDA TURN RIGHT INTO THORNTREE AVENUE JOINING SAVANNA DRIVE, TURN RIGHT INTO M1, TURN LEFT INTO HANS DETTMAN HIGHWAY (M34) INTO LIMPUS ROAD, LEFT INTO (M5) UNDERWOOD ROAD, TURN RIGHT INTO STAPLETON ROAD, TURN RIGHT M13, TURN LEFT INTO N3, TURN LEFT INTO OLD DUTCH ROAD, RIGHT MARKET ROAD, RIGHT SERVICE ROAD BEHIND ENGLISH MARKET, RIGHT INTO WARWICK AVENUE TAXI RANK NO.107 AND BACK TO WELBEDATCH WEST AND ST WENDOLINS TAXI RANK

12.2 2206R621004R00048151 - ST WENDOLINS - DURBAN VIA JACOBS

FROM ST WENDOLINS TAXI RANK TO WELBEDATCH WEST INTO DERMAR ROAD TURN RIGHT INTO THORNTREE AVENUE JOINING SAVANNA DRIVE, TURN RIGHT INTO M1 (HIGGINSON HIGHWAY), TURN LEFT INTO SOUTH COAST ROAD (R102) TURN LEFT INTO BARRIER LANE, TURN LEFT INTO QUALITY STREET, TURN RIGHT INTO M4 PROCEED TO DURBAN, TURN LEFT INTO SMITH STREET, TURN RIGHT INTO WARWICK AVENUE TAXI RANK NO.107 WARWICK AVENUE AND RETURN TO ST WENDOLINS TAXI RANK

12.3 2206R62209WC00048152 - ST WENDOLINS TO ISIPINGO

FROM ST WENDOLINS TAXI RANK TO WELBEDACTH WEST INTO DERMAT ROAD TURN RIGHT INTO THORNTREE AVENUE JOINING SAVANNA DRIVE, TURN RIGHT INTO M1 (HIGGINSON HIGHWAY), TURN LEFT INTO SOUTH COAST ROAD (R102) TURN LEFT INTO PRINCE MCWAYIZENI DRIVE, LEFT INTO OLD MAIN ROAD (M35), RIGHT ALEXANDER AVENUE INTO TAXI RANK AND BACK TO WELBEDATCH WEST AND ST WENDOLINS TAXI RANK.

2206R62206RK00051171 - ST WENDOLINS TO PINETOWN 12.4

FROM APPROVED TAXI RANK IN ST WENDOLINS TURN RIGHT INTO M1 (RICHMOND ROAD) TURN LEFT INTO ABBOT FRANCIS ROAD, TURN RIGHT INTO HOSPITAL ROAD, LEFT INTO MARIANHILL HOSPITAL TAXI RANK AND BACK INTO HOSPITAL ROAD, TURN LEFT INTO ABBOT FRANCIS ROAD, TURN LEFT INTO M1 (RICHMOND ROAD) TURN LEFT INTO WESTMEAD ROAD, TURN RIGHT INTO CLARK ROAD, TURN RIGHT INTO ALEXANDER ROAD, TURN RIGHT INTO ALEXANDER ROAD, TURN LEFT INTO M1 (RICHMOND ROAD) BECOMING OLD MAIN ROAD, TURN RIGHT INTO ANDERSON ROAD STRAIGHT INTO ANDERSON TAXI RANK AND BACK TO ST WENDOLINS TAXI RANK.

FROM ST WENDOLINS TAXI RANK ALONG KLAARWATER ROAD TO KLAARWATER, TURN RIGHT INTO INTAKE ROAD, TURN LEFT INTO M1 (RICHMOND ROAD), TURN LEFT INTO ABBOT FRANCIS ROAD, TURN RIGHT INTO HOSPITAL ROAD, LEFT INTO MARIANHILL HOSPITAL TAXI RANK AND BACK INTO HOSPITAL ROAD, TURN LEFT INTO ABBOT FRANCIS ROAD, TURN LEFT INTO MESTMEAD ROAD, TURN RIGHT INTO CLARK ROAD, TURN RIGHT INTO ALEXANDER ROAD, TURN LEFT INTO MISTMEAD ROAD, TURN RIGHT INTO ALEXANDER ROAD, TURN LEFT INTO MISTMEM ROAD, TURN RIGHT INTO ALEXANDER ROAD, TURN LEFT INTO MISTMEM ROAD, TURN RIGHT INTO ALEXANDER ROAD, TURN RIGHT INTO ANDERSON ROAD STRAIGHT INTO ANDERSON TAXI RANK AND BACK TO KLAARWATER TAXI RANK AND ST

FROM ST WENDOLINS TAXI RANK INTO KLAARWATER ROAD, RIGHT INTO DERMAT ROAD TO LUGANDA, TURN LEFT INTO INTAKE ROAD, TURN LEFT INTO M1 (RICHMOND ROAD), TURN LEFT INTO ABBOT FRANCIS ROAD, TURN RIGHT INTO HOSPITAL ROAD, LEFT INTO MARIANHILL HOSPITAL TAXI RANK AND BACK INTO HOSPITAL ROAD, TURN LEFT INTO ABBOT FRANCIS ROAD, TURN LEFT INTO M1 (RICHMOND ROAD) TURN LEFT INTO WESTMEAD ROAD, TURN RIGHT INTO CIRCUIT ROAD, TURN RIGHT INTO CLARK ROAD, TURN RIGHT INTO ALEXANDER ROAD, TURN LEFT INTO M1 (RICHMOND ROAD) BECOMING OLD MAIN ROAD, TURN RIGHT INTO ANDERSON ROAD STRAIGHT INTO ANDERSON TAXI RANK AND BACK INTO LUGAND TAXI RANK KLAARWATER TAXI RANK AND ST WENDOLINS TAXI RANK.

FROM ST WENDOLINS TAXI RANK TO WELDEDATCH WEST INTO DERMAT ROAD TURN RIGHT TO THORNTREE AVENUE JOINING SAVANNA DRIVE, TURN LEFT INTO M1 (RICHMOND ROAD) TURN LEFT INTO ABBOT FRANCIS ROAD, TURN RIGHT INTO HOSPITAL ROAD, LEFT INTO MARIANHILL HOSPITAL TAXI RANK AND BACK INTO HOSPITAL ROAD, TURN LEFT INTO ABBOT FRANCIS ROAD, TURN LEFT INTO M1 (RICHMOND ROAD) TURN LEFT INTO W1 (RICHMOND ROAD) TURN LEFT INTO M1 (RICHMOND ROAD, TURN RIGHT INTO CIRCUIT ROAD, TURN RIGHT INTO CLARK ROAD, TURN RIGHT INTO ALEXANDER ROAD, TURN LEFT INTO M1 (RICHMOND ROAD) BECOMING OLD MAIN ROAD.



GAZETTE

LGKZNG33-2022-NOV

REGION: ALL

1)	Applica	ation Number: AFF01390	47

3) Applicant: SB MKHIZE ID NO. 7312240481087

Association: KWAMAKHUTHA UTD TAXI OWNERS ASSOCIATION

Existing Licence Holder: AM MTHETHWA 5)

ID NO. 6303105703088

2) Gazette Number: LGKZNG33-2022-NOV

4) **Applicant Address:** 749 KWAM-KHUTHA T/SHIP P O AMANZIMTOTI 4126

Existing Licence Holder Address: P O BOX 11462 6)

LIMZINTO KWAZULU NATAL KWA-ZULU NATAL 4200

Type of application: DECEASED TRANSFER AND NEW OPERATING 7)

9) Vehicle Type: MINIBUS TAXI

11) Region: NINGIZMU 1

Operating Licence Number: LKNKZN0113958 8)

10) 1 X 9-16 (SEATED) + 0 (STANDING)

12.1

2206QO2209WC00050300 - KWAMAKHUTHA TO ISIPINGO
FROM KWAMAKHUTHA TAXI RANK MTHAMBO ROAD PASSING KWAMAKHUTHA WASTE WATER TURN RIGHT TO SECTION 9,10,11 TURN LEFT TO
KWAMAKHUTHA COMPREHENSIVE HIGH SCHOOL PASSING SIFISO SUPERMARKET TO KWAMAKHUTHA COMPREHENSIVE HIGH SCHOOL PASSING
KWAMAKHUTHA SPORTS GROUND PROCEED TO SECTION 19,20,21,22,23 PASSING GOSPEL CHURCH TURN RIGHT USING SOMPUKANE ROAD TO
TIOXIDE, EZIMBOKODWENI PASSING KUSAKUSA PRIMARY SCHOOL, ZUZUMQHUELE HIGH SCHOOL, PASSING EKUHLENGI HOSPITAL, ORIENT
PRIMARY SCHOOL LEFT INTO OLD MAIN ROAD, LEFT INTO PARDY ROAD AND PROCEED TO THE TAXI RANK IN PARDY ROAD, ISIPINGO, AND RETURN
ALONG THE SAME ROUTE IN REVERSE.

12.2

2206QO2209WC00050301 - MAKHUTHA TO ISIPINGO FROM WADE ROAD EZIMANGWENI TURN RIGHT TO ADAMS ROAD STRAIGHT TO WOODHOUSE SUPERMARKET THEN TURN RIGHT M35, PASSING KWAMAKHUTHA CEMETERY, KWAMBONWA, TIOXIDE, EKHLENGENI HOSPITAL, ORIENT PRIMARY SCHOOL IN LOTUS PARK STRAIGHT TO ISIPINGO PARDY ROAD TAXI RANK DIRECT AND RETURN.

12.3

2206QO2209WC00050303 - KWAMAKHUTHA TO ISIPINGO FROM KWAMAKHUTHA TAXI RANK, MTHAMBO ROAD TO KWASHABALALA USING OLD MAIN ROAD (M35), TURN TO AMANZIMTOTI ROAD TURN LEFT TO M37 PROCEED TO MOSS KOLNICK ROAD TURN LEFT TO LAVENDER GATE DRIVE TO INDUSTRIAL PARK AUNDE FACTORY AND RETURN ALONG THE SAME ROUTE IN REVERSE.



LGKZNG33-2022-NOV

REGION: ALL

Application Number: APP0141886 1)

3) Applicant: AMEER KALOO AND SONS AMEER KALOO AND SONS

ID NO. 1988/009361/23
Association: NOT AVAILABLE

Existing Licence Holder: NOT APPLICABLE 5)

ID NO. NOT APPLICABLE

Gazette Number: LGKZNG33-2022-NOV 2)

4) Applicant Address: **VERULAM**

Existing Licence Holder Address: 6)

NOT APPLICABLE

Type of application: NEW OPERATING LICENCE 7)

9) Vehicle Type: BUS 8) Operating Licence Number: 1288431

1 X 32 (SEATED) + 11 (STANDING) 10)

Region: ETHEKWENI AND ILEMBE 11)

12.1

KZPRERC2891257 - VARIOUS BUS ROUTES – AMEER KALOO AND SONS CC PASSENGERS AND THEIR PERSONAL EFFECTS: FROM BUS STOP OPPOSITE HOUSE B.131 COTTONWOOD DRIVE TRENANCE PARK PHASE 3, VERULAM (MAGISTERIAL DISTRICT OF INANDA TO

FROM BUS STOP OPPOSITE HOUSE B.131 COTTONWOOD DRIVE TRENANCE PARK PHASE 3, VERULAM (MAGISTERIAL DISTRICT OF INANDA TO SOLIDERSWAY BUS RANK DURBAN) (MAGISTERIAL DISTRICT OF DURBAN) AND RETURN.
FROM BUS STOP OPPOSITE HOUSE 131, COTTONWOOD DRIVE, TRENANCE PARK PHASE 3, VERULAM MAGISTERIAL DISTRICT OF INANDA PROCEED ALONG COTTONWOOD DRIVE TO JUNCTION WITH MADRONA DRIVE, TURN RIGHT ALONG MADRONA DRIVE TO JUNCTION WITH COTTONWOOD DRIVE TO JUNCTION WITH ROAD 93, TURN RIGHT ALONG ROAD 93 TO JUNCTION WITH ROAD 2, TURN RIGHT ALONG ROAD 93 TO JUNCTION WITH ROAD 2, TURN RIGHT ALONG ROAD 2 AND PROCEED INTO AND ALONG ROAD 94 TO JUNCTION WITH ROAD M4 (398) PROCEED SOUTH ON ROAD M4 (398) INTO AND ALONG LEO BOYD HIGHWAY, CONTINUE ALONG LEO BOYD HIGHWAY INTO AND ALONG NORTHERN FREEWAY, CONTINUE INTO AND ALONG STANGER STREET, CONTINUE ALONG STANGER PRINCE ALFED STREET, RIGHT ALONG ORDINANCE ROADLEFT INTO SOLDIERS WAYINTO SOLDIERS WAY BUS RANK AND RETURN FROM BUS RANK ALONG SOLDIERS WAYINTO AND ALONG FIELD STREET, CONTINUE ALONG ALBERT STREET INTO AND ALONG CLO FORT ROAD, CONTINUE ALONG OLD FORT ROAD INTO AND ALONG STANGER STREET INTO AND ALONG LOOR ONTHERN FREE WAY INTO AND ALONG LEO BOYD HIGHWAY AND CONTINUE AS PER FORWARD JOURNEY.

TOTAL DISTANCE: 37 KILOMETERS.
FORWARD JOURNEY:
FROM VERULAM BUS RANK PROCEED VIA IRELAND STREET, ROAD 79, ROAD MR96, NATIONAL HIGHWAY (N2), MAIN ROAD 398 (R627), LIGHTHOUSE

FORM VERTULAM BUS RANK PROCEED VIA IRELAND STREET, ROAD 79, ROAD MR96, NATIONAL HIGHWAY (N2), MAIN ROAD 398 (R627), LIGHTHOUSE ROAD, TANAGAR WAY (UMHLANGA ROCKS TERMINUS) LAGOON DRIVE, OCEAN WAY, RIDGE ROAD, LIGHTHOUSE ROAD, ACROSS NATIONAL HIGHWAY (N2) INTO UMHLANGA ROCKS DRIVE (ROAD 92) PROCEED ACROSS ROAD 94 AND TURN LEFT INTO ADDISON DRIVE, ALONG ADDISON DRIVE TURN LEFT INTO WILLIAM CAMBELL DRIVE AND PROCEED ALONG THIS ROAD TO THE TERMINUS AT LA LUCIA MALL.

RETURN JOURNEY: FROM LA LUCIA MALL TERMINUS TO VERULAM BUS RANK VIA WILLIAM CAMBELL DRIVE, ADDISON DRIVE, UMHLANGA ROCKS DRIVE 9ROAD 92) ACROSS NATIONAL HIGHWAY (N2) SPUR INTO UMHLANGA ROCKS VIA ROUTE MENTIONED IN FORWARD JOURNEY, RETURN TO MAIN ROAD 398 (R627) AND PROCEED ALONG MAIN ROAD 398 (R627), NATIONAL HIGHWAY (N2) ROAD MR96, ROAD 79 AND IRELAND STREET TO TERMINUS IN

IRELAND STREET. SUBJECT TO THE CONDITIONS THAT ON THE FORWARD TRIPS BETWEEN VERULAM AND LA LUCIA MALL NO PASSENGERS BE SET DOWN BETWEEN SUBJECT TO THE CONDITIONS THAT ON THE PORWARD THIPS BETWEEN VERULAM AND A LUCIA MALL NO PASSENGERS BE SET DOWN BETWEEN VERULAM AND THE INTERSECTION OF THE NATIONAL HIGHWAY NZ AND ROAD R627 AND ON THE RETURN TRIPS BETWEEN LA LUCIA MALL AND VERULAM NO PASSENGERS SHALL BE PICKED UP BETWEEN THE SAID RESTRICTION POINT AND VERULAM.
PASSENGERS AND THEIR PERSONAL EFFECTS: FROM EKUPHAKAMENI STORE TO VERULAM BUS RANK AND RETURN.

ROUTE DESCRIPTION: FROM EKUPHAKAMENI STORE SITUATED ON ROAD 93, 3.5KILOMETERS FROM INANDA POLICE STATION PROCEED NORTH EAST ALONG R93 FROM EKUPHAKAMENI STORE SITUATED ON ROAD 93, 3.5KILOMETERS FROM INANDA POLICE STATION PROCEED NORTH EAST ALONG R93,
PASSING INANDA POLICE STATION, TAFULENI, WYLD MEMORIAL SCHOOL, PARUK STORE, CHUBBY'S GARAGE, CROSS OVER R102 (ROAD 2/1) THEN
TURN INTO IRELAND STREET ALONG IRELAND STREET CROSS OVER TODD STREET AND CONTINUE ALONG IRELAND STREET INTO VERULAM BUS
RANK AND RETURN TO EKUPHAKAMENI STORE AS ON THE FORWARD JOURNEY.
SUBJECT TO THE CONDITION THAT ON FORWARD TRIPS TO VERULAM NO PASSENGERS BE SET DOWN AT OR BEFORE REACHING INANDA POLICE
STATION AND ON THE RETURN TRIP TO EKUPHAKAMENI STORE NO PASSENGERS BE PICKED UP AT OR AFTER PASSING INANDA POLICE STATION.
PERSONS WHO HAVEORGANISED THEMSELVES INTO A GROUP AND THEIR PERSONAL EFFECTS:
FROM VERULAM BUS RANK TO POINTS WITHIN AN AREA WITH A RADIUS OF 160 (ONE HUNDRED AND SIXTY) KILOMETERS FROM VERULAM BUS RANK

AND RETURN.
SUBJECT TO THE EXPLICIT CONDITION THAT THE CONVEYANCE OF SUCH A GROUP OF PERSONS MAY ONLY BE UNDERTAKEN IF THE SAME
GROUPOF PERSONS UNDERTAKE THE FORWARD AND THE RETURN JOURNEY AS A PARTY FOR THE EXCLUSIVE MUTUAL PURPOSE TO ATTEND ONE OR MORE OF THE FOLLOWING OCCASIONS:

(I) A WEDDING

(II) A FUNERAL

(III) A RELIGIOUS GATHERING (IV) A SPORTS MEETING, EITHER AS COMPETITORS OR AS SPECTATORS (V) A PICNIC OR ANY OTHER SIMILAR FORM OF ORGANISED AMUSEMENTS OR RECREATION.

PASSENGERS AND THEIR PERSONAL EFFECTS FROM GUMEDE'S STORE TO VERULAM BUS RANK VIA PUCKREE'S STORE, K.P NAICKERS STORE, CHUBBY'S GARAGE, BALDEO'S HOUSE, VERULAM.
ROUTE SCHEDULE:
PASSENGERS AND THEIR EPRSONAL EFFECTS:
FROM VERULAM BUS RANK TO MCHUNU'S STORE ALONG NORTH COAST ROAD AND INANDA ROAD VIA BALDEO'S HOUSE, AMAOUTI BUS STOP AND

RETURN.
ROUTE SCHEDULE

PASSENGERS AND THEIR PERSONAL EFFECTS BETWEEN VERULAM AND LA LUCIA VIA UMHLANGA ROCKS ALONG THE FOLLOWING ROUTE: ROUTE SCHEDULE:

PASSENGERS AND THEIR PERSONAL EFFECTS FROM VERULAM BUS RANK TO AMEERKALLO'S STORE ALONG NORTH COAST ROAD AND INANDA ROAD VIA BALDOE'S HOUSE, AMOUTI BUS STOP AND RETURN. ROUTE SCHEDULE:

PASSENGERS AND THEIR PERSONAL EFFECTS: AMEERKALLO'S STORE TO VERULAM BUS RANK, VIA HARIPARSADH'S STORE, PARUK'S STORE, K.P. NAICKERS STORE CHUBBY GARAGE, BALDOE'S HOUSE VERULAM STATION AND RETURN ALL VIA INANDA ROAD. PROPOSED ADDITIONAL AUTHORITY
EXISTING AUTHORITY
EXISTING AUTHORITY

EXISTING AUTHORITY
FROM VERULAM BUS RANK PROCEED TO UMHLANGA ROCKS TERMINUS VIA IRELAND STREET, ROAD 79, ROAD MR96, NATIONAL HIGHWAY N2, ROAD R627, LIGHTHOUSE ROAD AND TANAGER WAY TO TERMINUS IN TANAGER WAY.
PROPOSED ADDITIONAL AUTHORITY
ROUTE 1: FROM VERULAM BUS RANK TO UMHLANGA ROCKS VIA OTTAWA, SIBAYA, GATEWAY AND RETURN.
FROM VERULAM BUS RANK TURN RIGHT INTO IRELAND STREET PROCEED INTO M27, ALONG M27, TURN RIGHT INTO R79
(OLD NORTH COAST ROAD) TO ARRIVE AT OTTAWA, PICK UP PASSENGERS IN OTTAWA AT BUS STOPS AND CONTINUE ALONG OL NORTH COAST
RANK TO ARRIVE AT JUNCTION R102, PHOENIX HIGHWAY AND M41, TURN LEFT INTO M41, ALONG M41 TURN LEFT INTO N2 NORTH BOUND, ALONG N2
NORTH TURN LEFT INTO SLIPWAY TO SIBAYA DRIVE, ALONG SIBAYA DRIVE ENTER RIGHT INTO SIBAYA CASINO BUS PARKING AREA, PICK UP AND
SET DOWN PASSENGERS, TURN AROUND TO ARRIVE AT SIBAYA DRIVE, ALONG SIBAYA DRIVE ARRIVE AT N2 SOUTH BOUND, ALONG NS SOUTH TURN
LEFT INTO SLIPWAY TO M41, TURN LEFT INTO M41, ALONG M41 TURN LEFT TO SLIPWAY INTO UMHLANGA ROCKS DRIVE, TURN LEFT INTO
UMHLANGA ROCKS DRIVE ALONG UMHLANGA ROCKS DRIVE AT GATEWAY SET DOWN PASSENGERS AT BUS STOPS AND PROCEED INTO



LGKZNG33-2022-NOV

REGION: ALL

LIGHTHOUSE ROAD, ALONG LIGHTHOUSE ROAD TURN LEFT INTO TANAGER WAY, ALONG TANAGER WAY INTO UMHLANGA ROCKS BUS RANK IN TANAGER WAY, RETURN TO VERULAM BUS RANK VIA TANAGER WAY RIGHT INTO LAGOON DRIVE RIGHT INTO LIGHTHOUSE ROAD AND CONTINUE AS PER FORWARD JOURNEY.

FROM VERULAM BUS BANK TO LIMHI ANGA BOCKS VIA M27 M4 SIBAYA GATEWAY AND BETLIBN

FROM VERULAM BUS RANK TURN RIGHT INTO IRELAND STREET, ALONG IRELAND STREET PROCEED INTO M27, ALONG M27 TURN RIGHT INTO M4, ALONG M4 TURN RIGHT INTO M5, ALONG M4 TURN RIGHT INTO M5, ALONG M4 TURN RIGHT INTO SIBAYA DRIVE, ALONG SIBAYA DRIVE TURN LEFT INTO SIBAYA CASINO BUS PARKING AREA. PICK UP AND SET DOWN PASSENGERS, TURN AROUND TO ARRIVE AT SIBAYA DRIVE, TURN LEFT INTO SIBAYA DRIVE TO ARRIVE AT N2 SOUTH BOUND, ALONG M2 SOUTH TURN LEFT INTO SIPWAY TO UMHLANGA ROCKS DRIVE, ALONG UMHLANGA ROCKS DRIVE AT GATEWAY SET DOWN PASSENGERS AT BUS STOPS AND PROCEED TO LIGHTHOUSE ROAD, ALONG LIGHTHOUSE ROAD TURN LEFT INTO TANAGER WAY, ALONG TANAGER WAY, INTO UMHLANGA ROCKS BUS RANK IN TANAGER WAY RETURN TO VERULAM BUS RANK VIA TANAGER WAY SIGHT INTO LIGHTHOUSE ROAD TO CONTINUE AS PER EORDWARD IN LIBINEY. WAY RIGHT INTO LAGOON DRIVE, RIGHT INTO LIGHTHOUSE ROAD AND CONTINUE AS PER FORWARD JOURNEY CHARTER SERVICE

FROM SUB 116 OF FARM INANDA TO 818 TO A PRE-ARRANGED PICK-UP POINT WITHIN THE METROPOLITAN AREA OF ETHEKWINI AND FROM SUCH POINTS TO POINTS WITHIN THE REPUBLIC OF SOUTH AFRICA AND RETURN PERSONS AND THEIR PERSONAL EFFECTS:

FROM TRENANCE PARK PHASE 3, TRENANCE PARK PHASE 1, MOUNTVIEW TOWNSHIP VERULAM TO SOLDIERS WAY BUS RANK IN DURBAN

FROM TREMANCE PARK PHASE 3, THENANCE PARK PHASE 1, MOUNT VIEW TOWNSHIP VENOLAMI TO SOLDIERS WAT BOSTRIKEN DOTION:
ROUTE DESCRIPTION:
FROM BUS STOP OPPOSITE HOUSE NUMBER 13, COTTONWOOD DRIVE, TRENANCE PARK PHASE 3, VERULAM, MAGISTERIAL DISTRICT OF INANDA, PROCEED ALONG COTTONWOOD DRIVE TO JUNCTION WITH MADRONA DRIVE TO JUNCTION WITH COTTONWOOD DRIVE, TURN RIGHT INTO COTTONWOOD DRIVE, ALONG COTTONWOOD DRIVE, TURN RIGHT INTO COTTONWOOD DRIVE, ALONG COTTONWOOD DRIVE TURN RIGHT INTO LINK ROAD, PROCEED ALONG LINK ROAD INTO TRENANCE DRIVE, TURN RIGHT INTO MARULA CIRCLE, ALONG MARULA CIRCLE PROCEED SOUTH THEN EAST AND THEN NORTH AND WEST TO JUNCTION WITH MARULA CIRCLE THEN TURN RIGHT INTO MARULA CIRCLE ALONG MARULA CIRCLE TURN INTO MAPLE DRIVE THEN TO MARULA CIRCLE ALONG MARULA CIRCLE TURN INTO MAPLE DRIVE THEN THE ALONG TO THE ALONG TO TENANCE DRIVE ALONG THENANCE DRIVE THEN ALONG THE RIGHT INTO ROAD 16 ALONG ROAD 16, ALONG ROAD 16 TURN MAPLE DRIVE TURN LEFT INTO TRENANCE DRIVE, ALONG TRENANCE DRIVE TURN RIGHT INTO ROAD 16 ALONG ROAD 16, ALONG ROAD 16 TURN RIGHT MR 93 ALONG MR93 TURN RIGHT INTO JACARANDA DRIVE (MOUNT VIEW TOWNSHIP), ALONG JACARANDA DRIVE TURN LEFT INTO BRIDGEFORD DRIVE, ALONG BRIDGEFORD DRIVE, ALONG BRIDGEFORD DRIVE TURN LEFT INTO KATZKOP DRIVE, ALONG KATZKOP DRIVE TURN LEFT INTO AMORA DRIVE, ALONG BRIDGEFORD DRIVE, ALONG BRIDGEFORD DRIVE TURN LEFT INTO MATKOP DRIVE, ALONG KATZKOP DRIVE TURN LEFT INTO AMORA DRIVE, ALONG AMORO DRIVE TURN LEFT INTO ALONG TURN LEFT INTO AMORA DRIVE, ALONG CROSS OVER MR93 INTO ROSEMARY DRIVE (BRINDHAVEN TOWNSHIP) ALONG ROSEMARY DRIVE TURN RIGHT INTO JABORA ALONG FAIRVIEW ROAD, ALONG FAIRVIEW ROAD TURN RIGHT INTO TODD STREET, ALONG TODD STREET TURN RIGHT INTO IRELAND STREET, ALONG IRELAND STREET PROCEED SOUTH INTO R79 ALONG R79 (OLD NORTH COAST ROAD) TURN RIGHT INTO TODD STREET, ALONG IRELAND STREET PROCEED SOUTH INTO R79 ALONG R79 (OLD NORTH COAST ROAD) TURN RIGHT INTO TODD STREET, ALONG IRELAND STREET PROCEED SOUTH INTO R79 ALONG R79 (OLD NORTH COAST ROAD) TURN RIGHT INTO RIGHT INTO AND ALONG NORTHERN FREEWAY THEN LEFT INTO SLIPWAY TO JUNCTION WITH ATHLONE DRIVE, TURN RIGHT INTO ATHLONE DRIVE, ALONG ATHLONE DRIVE LEFT INTO AMPAULORS DRIVE, ALONG ATHLONE DRIVE LEFT INTO AMPAULORS DRIVE, ALONG ATHLONE DRIVE LEFT INTO AND ALONG MR8 AVENUE, ALONG MR8 AVENUE TURN RIGHT INTO WALTER GILBERT ROAD, ALONG WALTER GILBERT ROAD THEN INTO SLIPWAY TO JUNCTION WITH ATHLONE DRIVE TO AND ALONG ATHLONE DRIVE ALONG WALTER GILBERT ROAD INTO AND ALONG MR8 AVENUE INTO AND ALONG ATHLONE DRIVE INTO AND ALONG ATHLONE DRIVE INTO AND ALONG ATHLONE DRIVE INTO AND ALONG HIRD RECEWAY INTO AND ALONG LEO BOYD HIGHWAY AND CONTINUE AS PER FORWARD JOURNEY. NORTH COAST ROAD INTO UMGENI ROAD ALONG UMGENI ROAD PROCEED INTO SOLDIERS WAY THEN INTO SOLDIERS WAY BUS RANK AND RETURN FROM SOLDIERS WAY BUS RANK INTO AND ALONG FIELD STREET, INTO AND ALONG ALBERT STREET INTO AND ALONG UMGENI ROAD PROCEED INTO SOLDIERS WAY THEN INTO SOLDIERS WAY BUS RANK AND RETURN FROM SOLDIERS WAY THEN INTO SOLDIERS WAY BUS RANK AND RETURN FROM SOLDIERS WAY BUS RANK INTO AND ALONG FIELD STREET, INTO AND ALONG ALBERT STREET INTO AND ALONG UMGENI ROAD, INTO AND ALONG OLD NORTH COAST ROAD, TURN RIGHT INTO SLIPWAY TO JUNCTION WITH ROAD 94 AND CONTINUE AS PER FORWARD JOURNEY.

TOTAL DISTANCE 40KILOMETERS
FARE R2.00 PER SINGLE JOURNEY.
PROPOSE

PROPOSED ADDITIONAL AUTHORITY
EXISTING ADDITIONAL AUTHORITY
PASSENGERS AND THEIR PERSONAL EFFECTS FROM VERULAM BUS RANK TO MEER KALOO'S STORE ALONG NORTH COAST ROAD AND INANDA ROAD VIA BALDOE'S HOUSE AMOUTI BUS STOP AND RETURN.

FROM AMEERKALOO'S BUS DEPOT AT JUNCTION OF R98 AND D1652, TARRED ROAD P100 TO MTHETHWA'S KRAAL, UMZINYATHI MARKET, ROAD 718 FAYA SOCCER GROUND AT EGUGWINI, NYONI SCHOOL, QUADI COURT, SEMES STORE AT OGODWENI AREA TO AMEERKALOO'S BUS DEPOT VIA ROADS D1609, D1608, ZM625 AND D1652. ROUTE DESCRIPTION:

FROM MTHETHWA'S KRAAL SITUATED SOUTH AND WEST OF UMZINYATHI RIVER AND WEST OF TARRED ROAD P100 PROCEED SOUTH ALONG TARRED ROAD P100 AND AT UMZINYATHI MARKET TURN RIGHT INTO ROAD 718, ALONG ROAD 718 TO FAYA SOCCER GROUND NEAR ODLAWINI'S KRAAL AT EGUGWINI, TURN AROUND AND ALONG ROAD 718 TO P100 TURN RIGHT INTO ROAD P100 ALONG ROAD P100 TURN RIGHT INTO ROAD NAMAL AT EGGGWINI, TORN AROUND AND ALONG HOAD 718 TO F100 TORN HIGHT INTO HOAD F100 TORN HIGHT INTO HOAD D1613, ALONG D1613 TO NYONI SCHOOL, TURN AROUND AND ALONG D1613 TO ROAD F100 TIGHT INTO P100 AND ALONG P100 TURN RIGHT INTO D1607 PASSING QADI COURT TURN RIGHT INTO P100 TO SEMES STORE TURN LEFT CROSS OVER BRIDGE INTO D1609 TO JUNCTION WITH D1608 LEFT INTO D1608 ALONG D1608 PROCEED INTO ZM695 TO JUNCTION WITH D1652 TURN RIGHT INTO D1652 TO JUNCTION WITH R98 AT AMEERKALOO'S BUS DEPOT, TURN RIGHT INTO R98 ALONG R98 TURN LEFT INTO R93 (M27) ALONG M27 (R93) CROSS OVER R102 TURN LEFT INTO IRELAND STREET, ALONG IRELAND STREET TURN LEFT INTO VERULAM BUS RANK, RETURN AS PER FORWARD JOURNEY.

AS AND WHEN REQUIRED.

AS AND WHEN REQUIRED.
PERSONS WHO HAVE ORGANISED THEMSELVES INTO A GROUP AND THEIR PERSONAL EFFECTS:
FROM POINTS WITHIN THE MAGISTERIAL DISTRICT OF INANDA AND NDWEDWE TO POINTS WITHIN THE REPUBLIC OF SOUTH AFRICA AND RETURN
TO POINTS WITHIN THE MAGISTERIAL DISTRICT OF INANDA AND NDWEDWE. SUBJECT

TO THE EXPLICIT CONDITION THAT THE CONVEYANCE OF SUCH A GROUP OF PERSONS MAY ONLY BE UNDERTAKEN IF THE SAME GROUP OF PERSONS UNDERTAKE THE FORWARD AND THE RETURN JOURNEY AS A PARTY FOR THE EXCLUSIVE MUTUAL PURPOSE TO ATTEND ONE OR MORE OF THE FOLLOWING OCCASIONS:-

- A WEDDING
- A FUNERAL
- A RELIGIOUS GATHERING'A SPORTS MEETING FITHER AS COMETITORS OR AS SPECTATORS
- A PICNIC OR ANY OTHER SIMILAR FORM OR ORGANISED AMUSEMENT OR RECREATION

BOLITE SCHEDULE

PASSENGERS AND THEIR PERSOANL EFFECTS FROM NKOSINATHI HIGH SCHOOL, WITHIN THE MAGISTERIAL DISTRICT OF NDWEDWE TO UMHLANGA ROCKS VIA LA LUCIA MALL WITHIN THE MAGISTERIAL DISTRICT OF INANDA, ALONG THE FOLLOWING ROUTE. FORWARD JOURNEY:

FORWARD JOURNEY:
DEPART FROM NKOSINATHI HIGH SCHOOL PROCEED NORTH ALONG ZD1608 TO JUNCTION WITH ZM203 LEFT INTO ZM203 THEN PROCEED INTO
ZM302, ALONG ZM302 TO JUNCTION WITH MR93 TURN RIGHT INTO MR93 LEFT INTO MR95 PROCEED INTO WESTHAM DRIVE (PHOENIX) ALONG
WESTHAM DRIVE INTO LENHAM DRIVE, RIGHT INTO PHOENIX HIGHWAY, RIGHT INTO STONEBRIDGE DRIVE RIGHT INTO R102 LEFT INTO GLEN ANIL
(OLD NORTH COAST ROAD) ALONG OLD NORTH COAST ROAD LEFT INTO SNEEZEWOOD LANE, RIGHT GLEN ANIL STREET, LEFT INTO SAGEWOOD
WAY, RIGHT INTO UMHLANGA ROCKS DRIVE, LEFT INTO ADDISON DRIVE, LEFT INTO WILLIAM CAMPBELL DRIVE, LEFT INTO ARMSTRONG AVENUE,
RIGHT INTO FOREST DRIVE, (LINK ROAD) LEFT INTO RIDGE ROAD, RIGHT INTO LIGHTHOUSE ROAD LEFT INTO TANAGER WAY, LEFT INTO UMHLANGA
ROCKS BUS RANK IN TANAGER WAY.
SUBJECT TO THE RESTRICTION THAT NO PASSENGERS BE PICKED UP OR SET DOWN WITHIN THE BOUNDARIES OF PHOENIX.

PERSONS AND THEIR PERSONAL EFFECTS

ROM VERULAM BUS ROUTE, VERULAM (MAGISTERIAL DISTRICT OF INANDA) TO SOLDIERS WAY BUS RANK, DURBAN

FROM VERULAM BUS BANK TURN RIGHT INTO IRFLAND STREET. ALONG IRELAND STREET TO JUNCTION WITH WICK STREET AND BOAD 93. TURN FROM VENULAM BUS HANK TURK RIGHT INTO HELAND STREET, ALONG IRELAND STREET TO JUNCTION WITH WICK STREET AND HOAD 93, TORM RIGHT INTO ROAD 93 TO JUNCTION WITH ROAD 24, TURK LEFT INTO ROAD 24 AND PROCEED INTO AND ALONG ROAD 94 TO JUNCTION WITH ROAD M4 (398) PROCEED SOUTH ON ROAD M4 (398) INTO AND ALONG LEO BOYD HIGHWAY, CONTINUE ALONG LEO BOYD HIGHWAY INTO AND ALONG NORTHERN FREEWAY, RIGHT INTO ARGYLE ROAD, ALONG ARGYLE ROAD TURK LEFT INTO UMGENI ROAD, PROCEED ALONG WIGHEN ROAD TO SOLIDERS WAY, RIGHT INTO QUEEN STREET, RIGHT INTO RUSSELL STREET LEFT INTO LEOPOLD STREET ALONG LEOPOLD STREET ALONG LEOPOLD STREET HORD LEOR STREET TURK RIGHT INTO WARWICK AVENUE THEN TURK RIGHT INTO ALICE STREET, ALONG ALICE STREET INTO OLD FORT ROAD, ALONG OLD



LGKZNG33-2022-NOV

REGION: ALL

FORT ROAD, TURN RIGHT INTO SOLDIERS WAY INTO SOLDIERS WAY BUS RANK.

OUTWARD ROUTE

FROM SOLDIERS WAY BUS RANK, TURN RIGHT INTO PRINCE EDWARD STREET, RIGHT INTO SOLDIERS WAY, RIGHT INTO QUEEN STREET, RIGHT ITNO RUSSELL STREET, LEFT INTO LEOPOLD STREET, RIGHT INTO WARWICK AVENUE, RIGHT INTO ALICE STREET, LEFT INTO ALBERT STREET, LEFT INTO UMGENI ROAD, RIGHT INTO ARGYLE ROAD, LEFT INTO NORTHERN FREEWAY INTO LEO BOYD HIGHWAY AND CONTINUE AS PER FORWARD JOURNEY. ALTERNATIVELY:

FROM SOLIDERS WAY BUS RANK FOLLOW FIELD STREET, ALBERT STREET, UMGENI ROAD, ARGYLE ROAD, NORTHERN FREEWAY, LEO BOYD HIGHWAY AND CONTINUE AS PER FORWARD JOURNEY.

DISTANCE 32KM

FARE: R2.00 SINGLE
ROUTE SCHEDULE:
PASSENGERS AND THEIR PERSONAL EFFECTS FROM NKOSINATHI HIGH SCHOOL, WITHIN THE MAGISTERIAL DISTRICT OF NDWEDWE TO UMHLANGA
ROCKS VIA LA LUCIA MALL WITHIN THE MAGISTERIAL DISTRICT OF INANDA, ALONG THE FOLLOWING ROUTE:

ROCKS VIA LA LUCIA MALL WITHIN THE MAGISTERIAL DISTRICT OF INANDA, ALONG THE FOLLOWING ROUTE: FORWARD JOURNEY:

DEPART FROM NKOSINATHI HIGH SCHOOL PROCEED NORTH ALONG ZD1608 TO JUNCTION WITH ZM203, LEFT INTO ZM203 THEN PROCEED INTO ZM302 ALONG ZM302 TO JUNCTION WITH MR93, TURN RIGHT INTO MR93 LEFT INTO MR95 PROCEED INTO WESTHAM DRIVE (PHOENIX) ALONG WESTHAM DRIVE INTO LENHAM DRIVE, RIGHT INTO PHOENIX HIGHWAY, RIGHT INTO STONEBRIDGE DRIVE, RIGHT INTO R102 LEFT INTO GLEN ANIL (OLD NORTH COAST ROAD) ALONG OLD NORTH COAST ROAD LEFT INTO SNEEZEWOOD LANE RIGHT GLEN ANIL STREET, LEFT INTO SAGEWOOD WAY RIGHT INTO UMHLANGA ROCKS DRIVE LEFT INTO ADDISON DEIVE LEFT INTO WILLAIM CAMPBELL DRIVE, LEFT INTO ARMSTRONG AVENUE, RIGHT INTO FOREST DRIVE (LINK ROAD) LEFT INTO RIDGE ROAD RIGHT INTO LIGHTHOUSE ROAD LEFT INTO TANAGER WAY.

RETURN JOURNET:

FROM UMHLANGA ROCKS BUS RANK IN TANAGER WAY LEFT INTO TANAGER WAY RIGHT INTO LAGOON DRIVE, RIGHT INTO LIGHTHOUSE ROAD LEFT INTO RIDGE ROAD RIGHT INTO FORREST DRIVE (LINK ROAD) TO ARMSTRONG AVENUE LEFT INTO ARMSTRONG AVENUE RIGHT INTO WILLIAM CAMPBELL DRIVE LEFT INTO ADDISON DRIVE THEN AS PER FORWARD ROUTE IN REVERSE.

SUBJECT TO THE RESTRICTION THAT NO PERSONS BE PICKED UP OR SET DOWN WITHIN THE BOUNDARIES OF PHOENIX.



LGKZNG33-2022-NOV

1)	Application Number: APP0142972	2)	Gazette Number: LGKZNG33-2022-NOV
3)	Applicant: ZN MLOTSHWA	4)	Applicant Address:
	ID NO. 5906285494087 Association: MAHLABATHINI-ULUNDI TRANS. ASSOCIATION		P O BOX 325 MAHLABATHINI
			3865
5)	Existing Licence Holder: NOT APPLICABLE ID NO. NOT APPLICABLE	6)	Existing Licence Holder Address: NOT APPLICABLE
	ID NO. NOT ALL ELOADED		NOTALLEGABLE
	Time of annihoption, ADD AUTHORICATIONS/DOUTES	•	One wating Lieuwee Number: LOV7N000000001
7)	Type of application: ADD AUTHORISATIONS/ROUTES	8)	Operating Licence Number: LGKZN0803000391
9) 11)	Vehicle Type: MINIBUS Region: ZULULAND	10)	1 X 14 (SEATED) + 0 (STANDING)
12.1	KZPRERC2797030 - ULUNDI TO MABEDLANA (LOCAL)		
	FROM ULUNDI PLAZA TAXI RANK TURN RIGHT TO JOIN PRINCESS MAGGO GUMEDE STREET WHICH BECOMES UMKHULUTSHANE STREET AND TUR LOADING AND OFFLOADING ALONG THE ROAD, TURN RIGHT ON THE RES OFFLOADING ALONG THE ROAD AND TURN BACK TO ULUNDI PLAZA TAXI	N TO JOIN SERVOIR T	P734 ROAD TO NDLOVANE HIGH SCHOOL ROAD.GO STRAIGHT, ANKS TOWARDS MHLAHLANE RESERVE LOADING AND
12.2	KZPRERC2797079 - ULUNDI TO MKHAZANA (LOCAL) FROM ULUNDI PLAZA TAXI RANK TURN RIGHT TO JOIN PRINCESS MAGOG LOADING ALONG THE ROAD STRAIGHT AND PASS MAQHINGA HIGH SCHC BACK TOWARDS WHITE UMFOLOZI BRIDGE TOWARDS KWAMJIBHA RESE ROUTE.	OOL TURN	RIGHT TOWARDS GODLUMKHONTO PRIMARY SCHOOL AND TURN
12.3	KZPRERC2797128 - ULUNDI TO UNIT A (LOCAL) FROM ULUNDI PLAZA TAXI RANK TURN RIGHT TO JOIN PRINCESS MAGOO MNYAMANA ROAD TURN LEFT TO JOIN MFOLOZI STREET AND TURN BACI		
12.4	KZPRERC2797226 - ULUNDI TO MASHONA (LOCAL) FROM ULUNDI PLAZA TAXI RANK TURN RIGHT TO JOIN PRINCESS MAGOG LOADING ALONG THE ROAD, PASS MAHLABATHINI PRIMARY SCHOOL TUR PROCEED TO ST. FRANCIS HOSPITAL AND TURN BACK TO ULUNDI PLAZA	RN RIGHT	TO JOIN P702 LOADING AND OFF LOADING ALONG THE ROAD
12.5	KZPRERC2797275 - ULUNDI TO NKONJENI (LOCAL) FROM ULUNDI PLAZA TAXI RANK TURN RIGHT TO JOIN PRINCESS MAGOG JOIN P244-MAYIWANE-MASHONA JUNCTION TURN RIGHT WITH D1721 TO PROCEED TO KWAPHINDANGENE RESERVE LOADING AND OFF LOADING LOADING ALONG THE ROAD, PROCEED WITH D1717 TO VEZUNYAWO ANI RANK USING THE SAME ROUTE.	NKONJENI ALONG TH	HOSPITAL LOADING AND OFF LOADING ALONG THE ROAD HE ROAD, PROCEED TO KWANGILAZI STORE LOADING AND OFF
12.6	KZPRERC2797324 - ULUNDI TO NHLAZATSHE (LOCAL) FROM ULUNDI PLAZA TAXI RANK TURN RIGHT TO JOIN PRINCESS MAGOG LEFT WITH P244 PROCEED TO MHLAHLANE RESERVE LOADING AND OFF NHLAZATSHE RESERVE LOADING AND OFF LOADING ALONG THE ROAD A	LOADING A	ALONG THE ROAD, PASS THWASANE HIGH SCHOOL PROCEED TO
12.7	KZPRERC2797373 - ULUNDI TO XOLO \ LOMO (LOCAL) FROM ULUNDI PLAZA TAXI RANK TURN RIGHT TO JOIN PRINCESS MAGOG RIGHT TO JOIN P702 PROCEED AND PASS MASHONA, PASS ST FRANSIS, ROAD AND PROCEED TO XOLO LOADING AND OFF LOADING ALONG THE ALONG THE ROAD AND TURN LEFT TO XASANA RESERVE LOADING AND O LOMO RESERVE LOADING AND OFF LOADING ALONG THE ROAD, PROCEE PROCEED WITH P702 AND PASS LOMO CLINIC LOADING AND OFF LOADIN WITHP702 LOADING AND OFF LOADING ALONG THE ROAD AND TURN BAG	PASS KWA ROAD PR OFF LOADI ED TO ISIP IG ALONG	NUTHELA RESERVE, LOADING AND OFF LOADING ALONG THE OCEED TO ISPHIVA RESERVELOMO LOADING AND OFF LOADING ING ALONG THE ROAD.AND TURN BACK TO P702 PROCEED TO HIVA RESERVE LOADING AND OFF LOADING ALONG THE ROAD THE ROAD AND PASS MTHUNZIWOXOLO SCHOOL PROCEED
12.8	KZPRERC2797422 - ULUNDI TO NTANDAKUWELA (LOCAL). FROM ULUNDI PLAZA TAXI RANK TURN RIGHT TO JOIN PRINCESS MAGOG RIGHT TO JOIN P702 AND PROCEED TO NTANDAKUWELA RESERVE LOAD RESERVE LOADING AND OFF LOADING ALONG THE ROAD, PROCEED TO S ALONG THE ROAD AND TURN BACK TO ULUNDI –PLAZA TAXI RANK USING	ING AND C SANGOYAI	OFF LOADING ALONG THE ROAD, PROCEED TO MANEKWANE NE RESERVE LOADING AND OFF LOADING AND OFF LOADING
12.9	KZPRERC2797471 - ULUNDI TO WELA (LOCAL) FROM ULUNDI-PLAZA TAXI RANK TURN RIGHT TO JOIN PRINCESS MAGOO WITH P702 AND TURN RIGHT TO WELA RESERVE LOADING AND OFF LOAL WITH SAME ROUTE TO ULUNDI-PLAZA TAXI RANK.		
12.10	KZPRERC2797520 - ULUNDI TO ZONDELA (LOCAL) FROM ULUNDI – PLAZA TAXI RANK TURN LEFT TO JOIN PRINCESS MAGOO JOIN KING MPANDE STREET, PASS KING MAGEBA PUBLIC SCHOOL AND B		
12.11	KZPRERC2797569 - ULUNDI TO THOKOZA (LOCAL) FROM ULUNDI – PLAZA TAXI RANK TURN RIGHT TO JOIN PRINCESS MAGC KING CETSHWAYO HIGHWAYP700 TURN RIGHT TOWARDS THENGISANG/ LOADING ALONG THE ROAD PROCEED TO THOKOZA RESERVE AND RETL	AYE PRIMA	RÝ SCHOOL AND PASS THOKOZA STORE LÓADING AND OFF
12.12	KZPRERC2797618 - ULUNDI TO EZIHLABENI (LOCAL) FROM ULUNDI-PLAZA TAXI RANK TURN RIGHT TO JOIN PRINCESS MAGOO JOIN KING CETSHWAYO)P700 PASS ONDINI MUSEUM TURN LEFT TO NDA' ULUNDI PLAZA TAXI RANK WITH SAME ROUTE.		
12.13	KZPRERC2797667 - ULUNDI TO NHLUNGWANE (LOCAL) FROM ULUNDI - PLAZA TAXI RANK TURN RIGHT TO JOIN PRINCESS MAGO NOUNGE PRIMARY SCHOOL, PASS MLABA TRIBAL AUTHORITY SCHOOL, I THE ROAD AND TURN BACK TO P700 TURN LEFT TO KWATHUTHU, PROCE TURN BACK TO P700, TURN LEFT TO NTABANKULU RESERVE LOADING AN DINDI RESERVE WITH P700 LOADING AND OFF LOADING ALONG THE ROAD LOADING ALONG THE ROAD LOADING ALONG THE ROAD AND TURN BACK TO P700 PROCEED AND PAS LOADING ALONG THE ROAD AND TURN BACK TO P700 PROCEED AND TURN LOADING ALONG THE ROAD AND BACK TO P700 PROCEED AND TURN LOADING ALONG THE ROAD AND BACK TO P700 PROCEED AND TURN LEFT BACK TO ULUNDI-PLAZA TAXI RANK USING THE SAME ROUTE.	TURN LEFT EED TO NK ND OFF LOA ND ,TURN F SS NHLUN) TURN RIG	TO NTILINGWE RESERVE LOADING AND OFF LOADING ALONG ONJANE LOADING AND OFF LOADING ALONG THE ROAD, AND ADING ALONG THE ROAD. TURN BACK TO P700 PROCEED TO RIGHT WITH D1702 TO NJOMELWANE RESERVE LOADING AND OFF GWANE HIGH SCHOOL TURN LEFT TO ZILULWANE RESERVE HIT WITH D1733 TO NQULWANE RESERVE LOADING AND OFF



KZPRERC2798255 - ULUNDI TO DUMANENI (LOCAL)

KZPRERC2798353 - ULUNDI TO NEWCASTLE (LONG DISTANCE)

12.24

12.25

12.26

ROUTE.

GAZETTE

LGKZNG33-2022-NOV

REGION: ALL

KZPRERC2797716 - ULUNDI TO OKHUKHO (LOCAL) FROM ULUNDI PLAZA TAXI RANK TURN RIGHT TO JOIN PRINCESS MAGOGO STREET, AND TURN LEFT TO JOIN KING DINIZULU HIGHWAY AND TURN LEFT TO KING CETSHWAYOVP700 PASS MGABABA RESERVE LOADING AND OFF LOADING ALONG THE ROAD PROCEED TO OKHUKHO MINE AND TURN 12.14 BACK TO ULUNDI PLAZA TAXI RANK USING THE SAME ROUTE 12.15 KZPRERC2797765 - ULUNDI TO DUMANENI (LOCAL) FROM ULUNDI PLAZA TAXI RANK TURN RIGHT TO JOIN PRINCESS MAGOGO STREET AND TURN LEFT TO KING CETSHWAYO\P700 AND TURN RIGHT TO DUMANENI RESERVE LOADING AND OFF LOADING ALONG THE ROAD PASS TSHENILOLWAZI SCHOOL PROCEED TO DUMANENI AND PASS KWAMAYISE STORE AND PROCEED TO EKUJULENI SCHOOL AND TURN BACK TO ULUNDI-PLAZA TAXI RANK USING THE SAME ROUTE. KZPRERC2797814 - ULUNDI TO HLOPHEKHULU (LOCAL)
FROM ULUNDI-PLAZA TAXI RANK TURN RIGHT TO PRINCESS MAGOGO STREET AND TURN LEFT TO KING DINIZULU HIGHWAY AND TURN LEFT TO
KING CETSHWAYO AND TURN LEFT WITH D1700 PROCEED TO HLOPHEKHULU TURN RIGHT TO D1715 PASS KWAGIJIMA STORE AND TURN BACK AND 12.16 TURN BACK AT HLOPHEKHULU RESERVE AND TURN BACK TO ULUNDI-PLAZA TAXI RANK USING THE SAME ROUTE KZPRERC2797863 - ULUNDI TO KWACEZA (LOCAL)
FROM ULUNDI PLAZA TAXI RANK ASSOCIATION TURN RIGHT TO JOIN PRINCESS MAGOGO STREET AND TURN RIGHT TO JOIN KING DINUZULU
HIGHWAY PROCEED TO JOIN P522,PROCEED TO MADAKA RESERVE LOADING AND OFF LOADING ALONG THE ROAD, PROCEED TO NDINDE RESERVE
LOADING AND OFF LOADING ALONG THE ROAD, PROCEED TO MAME RESERVE, LOADING AND OFF LOADING ALONG THE ROAD PROCEED WITH 12.17 LOADING AND OFF LOADING ALONG THE ROAD, PROCEED TO MAME RESERVE, LOADING AND OFF LOADING ALONG THE ROAD PROCEED WITH P52/R66 AND TURN LEFT WITH P487 TO KWACEZA PROCEED TO PHANGODE RESERVE LOADING AND OFF LOADIND ALONG THE ROAD, PROCEED TO EZIMFABENI RESERVE LOADING AND OFF LOADING ALONG THE ROAD, PROCEED TO DIABANE RESERVE LOADING AND OFF LOADING ALONG THE ROAD, PROCEED TO DAMBA RESERVE LOADING AND OFF LOADING ALONG THE ROAD, PROCEED TO NHLONGA RESERVE LOADING AND OFF LOADING ALONG THE ROAD, TURN WITH D1722 TO THULASIZWE RESERVE LOADING AND OFF LOADING ALONG THE ROAD, TURN WITH D1722 TO THULASIZWE RESERVE LOADING AND OFF LOADING ALONG THE ROAD, PROCEED TO KWADUVELA RESERVE, AND TURN LEFT TO THULASIZWE HOSPITAL AND TURN BACK TO CEZA HOSPITAL, PROCEED TO MPHONGOZINI SCHOOL LOADING AND OFF LOADING ALONG THE ROAD AND BACK TO ULUNDI PLAZA TAXI RANK USING THE SAME ROUTE. KZPRERC2797912 - ULUNDI TO ISITETEMU IDLEBE (LOCAL)
FROM ULUNDI-TAXI RANK AND TURN RIGHT TO JOIN PRINCESS MAGOGO STREET AND TURN RIGHT TO JOIN KING DINIZULU HIGHWAY AND TURN
LEFT TO JOIN P244 AND PROCEED PASS NKONJENI AREA, AND PROCEED TO MHLAHLANE RESERVE AND TURN RIGHT TO JOIN P704 PROCEED TO
KWAMAHLEZA RESERVE AND TURN RIGHT TO JOIN 2292,PROCEED TO GOQO RESERVE, PROCEED TO KWANGENETSHENI RESERVE AND TURN BACK
TO JOIN P704,PROCEED AND PASS IDLEBE STORE AND TURN RIGHT TO D1718, PASS IDLEBE SCHOOL AND TURN RIGHT WITH 2293 PROCEED TO
OGODWENI RESERVE PROCEED TO D1718 AND TURN RIGHT WITH P704 PASS MWELASE PRIMARY SCHOOL PROCEED TO MLOVU RESERVE AND
TURN BACK WITH P704 AND TURN RIGHT WITH D1719 TO ISITETEMU RESERVE LOADING AND OFF LOADING ALONG THE ROAD AND TURN BACK TO 12.18 ULUNDI -PLAZA TAXI RANK USING THE SAME ROUTE. KZPRERC2797961 - ULUNDI TO OSUTHU (LOCAL) 12.19 KZPHERCZ/97961 - JUDIO TO COUTHO (LOCAL)
FROM ULUNDI PLAZA TAXI RANK TURN RIGHT TO JOIN PRINCESS MAGOGO STREET AND TURN RIGHT TO JOIN KING DINIZULU HIGHWAY PROCEED
TO PS22 PASS NDINDE RESERVE PROCEED PASS KWAMAME TURN LEFT WITH D1820 TO OSUTU RESERVE LOADING AND OFF LOADING ALONG THE
ROAD PROCEED PASS SONKESHANA PRIMARY SCHOOL LOADING AND OFF LOADING ALONG THE ROAD ,PROCEED AND PASS OSUTHU SCHOOL
LOADING AND OFF LOADING ALONG THE ROAD PROCEED AND PASS QUEEN KAMSWELI SCHOOL LOADING AND OFF LOADING ALONG THE ROAD AND PROCEED TO OSUTHU TAXI RANK LOADING AND OFF LOADING ALONG THE ROAD AND TURN BACK TO ULUNDI PLAZA TAXI RANK USING THE KZPRERC2798010 - ULUNDI TO ESIGODIPHOLA (LOCAL) FROM ULUNDI PLAZA TAXI RANK AND TURN RIGHT TO JOIN PRINCESS MAGOGO STREET AND TURN LEFT TO JOIN KING DINIZULU HIGHWAY AND TURN RIGHT TO JOIN R34 LOADING AND OFF LOADING ALONG THE ROAD PROCEED AND PASS MAKHOSINI RESERVE AND TURN RIGHT TO LANDULWAZI PRIMARY SCHOOL AND PROCEED TO ESIGODIPHOLA RESERVE LOADING AND OFF LOADING ALONG THE ROAD, PROCEED AND PASS 12.20 ANDULWAZI PRIMARY SCHOOL LOADING AND OFF LOADING ALONG THE ROAD AND TURN BACK TO ULUNDI PLAZA TAXI RANK USING THE SAME KZPRERC2798059 - ULUNDI TO DENNY DALTON (LOCAL)
FROM ULUNDI PLAZA TAXI RANK AND TURN RIGHT TO JOIN PRINCESS MAGOGO STREET AND TURN LEFT TO JOIN KING DINIZULU HIGHWAY
PROCEED TO ULUNDI 19 WITH P52 AND TURN RIGHT TO JOIN R34, PROCEED TO EMAKHOSINI RESERVE LOADING AND OFF LOADING ALONG THE
PROCEED AND CROSS MAPHOMA BRIDGE PASS MPOFAZANA CRÈCHE PROCEED TO P47 AND TURN RIGHT TO DENNY DALTON PASS MDUMEZWENI
STORE LOADING AND OFF LOADING ALONG THE ROAD PROCEED AND TURN RIGHT WITH PASS BUHLEBELANGA SCHOOL LOADING AND OFF
LOADING ALONG THE ROAD AND TURN LEFT PASS MPUNGAMHLOPHE POLICE STATION LOADING AND OFF LOADING ALONG THE ROAD PASS
PENTECOSTAL CHURCH LOADING AND OFF LOADING ALONG THE ROAD PROCEED WITH D 3142 LOADING AND OFF LOADING ALONG THE ROAD AND 12.21 TURN LEFT WITH D 3144 PROCEED TO EZIBOMVU RESERVE AND TURN BACK TO ULUNDI-PLAZA TAXI RANK USING THE SAME ROUTE KZPRERC2798108 - ULUNDI TO BABANANGO (LOCAL DISTANCE) FROM ULUNDI – PLAZA TAXI RANK AND TURN RIGHT TO JOIN PRINCESS MAGOGO STREET AND TURN LEFT TO JOIN KING DINIZULU HIGHWAY, AND PROCEED TO ULUNDI 19 WITH R 66 TO JOIN R34 PASS EMAKHOSINI RESERVE AND TURN LEFT TO BABANANGO RESERVE WITH P432 LOADING AND OFF LOADING ALONG THE ROAD PROCEED WITH P432 TO BABANAGO PASS KONINGSDAL FARM PROCEED AND CROSS MPEMBENI BRIDGE 12.22 PROCEED TO P250, LOADING AND OFF LOADING ALONG THE ROAD TURN RIGHT TO JOIN P48 PROCEED TO BABANANGO LOADING AND OFF LOADING ALONG THE ROAD, THE ROAD, PASS BABANANGO VILLAGE PROCEED TO BABANANGO VILLAGE PROCEED TO BABANANGO TAXI RANK AND TURN BACK TO ULUNDI –PLAZA TAXI RANK USING THE SAME ROUTE SAME HOUTE.

KZPRERC2798157 - ULUNDI VIA KWACEZA TO VRYHEID (LONG DISTANCE)
FROM ULUNDI-PLAZA TAXI RANK TURN RIGHT TO JOIN PRINCESS MAGOGO STREET AND TURN RIGHT TO JOIN KING DINIZULU HIGHWAY PROCEED
TO JOIN P522, PROCEED TO MADAKA RESERVE LOADING AND OFF LOADING ALONG THE ROAD, PROCEED TO NDINDE RESERVE LOADING AND OFF
LOADING ALONG THE ROAD, PROCEED TO MAME RESERVE, LOADING AND OFF LOADING ALONG THE ROAD PROCEED WITH P522/A66 AND TURN
LEFT TO KWA-CEZA PROCEED TO PHANGODE RESERVE LOADING AND OFF LOADING ALONG THE ROAD, PROCEED TO EZIMFABENI RESERVE,
LOADING AND OFF LOADING ALONG THE ROAD, PROCEED TO DLABANE RESERVE LOADING AND OFF LOADING ALONG THE ROAD, PROCEED TO
DAMBA RESERVE LOADING AND OFF LOADING ALONG THE ROAD, PROCEED TO NHLONGA RESERVE LOADING AND OFF LOADING ALONG THE ROAD,
PROCEED TO KWA-BRUSH RESERVE LOADING AND OFF LOADING AND TURN BACK TO KWADUVELA RESERVE PROCEED TO P487 TURN RIGHT TO JOIN R34 ,TURN RIGHT AND PROCEED TO VRYHEID TAXI RANK OFF LOADING AND TURN BACK TO KWADUVELA USING THE SAME ROUTE. 12.23

FROM ULUNDI PLAZA TAX RANK TURN RIGHT TO JOIN PRINCESS MAGOGO STREET AND TURN LEFT TO JOIN KING DINUZULU AND TURN LEFT TO JOIN KING CETSHWAYO P700 PASS ONDINI MUSEUM PROCEED TO DUMANENI RESERVE LOADING AND OFFLOADING AND BACK THROUGH THE SAME

KZPRERC2798304 - ULUNDI TO DUNDEE (LONG DISTANCE)
FROM ULUNDI TAXI RANK TURN RIGHT TO JOIN PRINCESS MAGOGO AND TURN LEFT TO JOIN KING DINIZULU HIGHWAY JOIN R66, PROCEED TO
ULUNDI19 AND TURN RIGHT TO JOIN R34 PROCEED AND TURN LEFT TO JOIN R33, TURN LEFT AND PROCEED WITH R33 TO DUNDEE AND TURN RIGHT
TAXI RANK. OFFLOAD AND LOAD PASSENGERS BACK TO ULUNDI USING THE SAME ROUTE.

NZFHEROZ/39535-3 TUDIO TO NEWGOSTIE (LONG DISTANCE)
FROM ILUNDI PLAZA TAXI RANK TURN RIGHT TO JOIN PRINCESS MAGOGO TURN LEFT TO JOIN KING DINUZULU HIGHWAY JOIN R66 TURN RIGHT TO
JOIN R34 PROCEED AND TURN LEFT TO JOIN R 33 AND TURN LEFT PROCEED AND TURN RIGHT AT BLOOD RIVER INTERSECTION, PROCEED TURN
LEFT TO JOIN 2483 TURN LEFT TO JOIN N11 TURN RIGHT TO JOIN ALLEN STREET JOIN MURCHISON STREET AND TURN TO JURN TO JOIN ALLEN STREET AND TURN TO JURN TO JOIN ALLEN STREET JOIN WIRCHISON STREET AND TURN TO SAME ROUTE.



LGKZNG33-2022-NOV

REGION: ALL

| 12.27 KZPRERC2798402 - ULUNDI TO LADYSMITH (LONG DISTANCE)
FROM ULUNDI TAXI RANK TURN RIGHT TO JOIN PRINCESS MAGOGO STREET, TURN LEFT TO JOIN KING DINUZULU HIGHWAY, PROCEED TO ULUNDI
19 TURN RIGHT TO JOIN R34, PROCEED TO R33, PROCEED TO DUNDEE PROCEED TO R602, PROCEED TO N11 BECOMING NEWCASTLE ROAD,
PROCEED TO LADYSMITH TAXI RANK ON QUEEN STREET OFF LOADING AND LOADING AND BACK TO ULUNDI USING THE SAME ROUTE.

12.28 KZPRERC2797177 - ULUNDI TO UNIT C & D (LOCAL)
FROM ULUNDI PLAZA TAXI RANK TURN RIGHT TO JOIN PRINCESS MAGOGO STREET AND TURN LEFT JOIN KING ZWELITHINI STREET PROCEED AND
PASS UNIT C LOADING AND OFF LOADING ALONG THE ROAD PASS, PRINCE DABULAMANZI SCHOOL TURN RIGHT TO JOIN KING SHAKA STREET TO
SECTION D AND TURN LEFT TO JOIN DR. DENNIS MADIDE STREET PROCEEDING TO EMTHONJANENI STREET LOADING AND OFF LOADING ALONG
THE ROAD TURN RIGHT TO JON F.T MDLALOSE STREET LOADING AND OFF LOADING ALONG THE ROAD. TURN BACK TO ULUNDI PLAZA TAXI RANK

I2.29 KZPRERC2798206 - ULUNDI VIA KWADUVELA TO JOHANNESBURG (LONG DISTANCE)
FROM ULUNDI TAXI RANK TURN RIGHT TO JOIN PRINCESS MAGOGO STREET AND TURN RIGHT TO JOIN KING DINIZULU HIGHWAY AND TURN LEFT TO JOIN P822 PROCEED TO MADAKA RESERVE, PROCEED TO MAME RESERVE, PROCEED WITH P822N66 AND TURN LEFT TO P487 TO KWACEZA PROCEED TO PHANGODE RESERVE, PROCEED TO EZIMFABENI RESERVE, PROCEED TO DLABANE RESERVE PROCEED, TO DAMBA RESERVE PROCEED TO NHLONGA RESERVE, PROCEED TO KWADUVELA RESERVE PROCEED TO NHLONGA RESERVE, PROCEED TO KWABRUSH RESERVE, TURN WITH D1722 TO RESERVE, PROCEED TO KWADUVELA RESERVE PROCEED TO THULASIZWEVCEZA HOSPITAL, PROCEED TO MHONGOZINI SCHOOL PROCEED TO KWADUVELA LOADING PROCEED TO P487, TURN RIGHT TO JOIN R33, NAND TURN RIGHT TOWARDS VRYHEID, AND TURN LEFT TO JOIN R33 TURN RIGHT PROCEED TO JOIN N11 PROCEED TO VOLKRUST PROCEED TO R23, PROCEED TO N3, PROCEED TO M2 PROCEED TO JOIN RISSIK STREET PROCEED TO PARK CITY RANK, LOADING AND OFF LOADING ALONG THE ROAD AND TURN BACK TO ULUNDI USING THE SAME ROUTE.



LGKZNG33-2022-NOV

1)	Application Number: APP0142973	2)	Gazette Number: LGKZNG33-2022-NOV
3)	Applicant: ZN MLOTSHWA ID NO. 5906285494087 Association: MAHLABATHINI-ULUNDI TRANS. ASSOCIATION	4)	Applicant Address: P O BOX 325 MAHLABATHINI 3865
5)	Existing Licence Holder: NOT APPLICABLE ID NO. NOT APPLICABLE	6)	Existing Licence Holder Address: NOT APPLICABLE
7)	Type of application: ADD AUTHORISATIONS/ROUTES	8)	Operating Licence Number: LGKZN0803000192
9)	Vehicle Type: MINIBUS	10)	1 X 15 (SEATED) + 0 (STANDING)
11)	Region: ZULULAND		
12.1	KZPRERC2797030 - ULUNDI TO MABEDLANA (LOCAL) FROM ULUNDI PLAZA TAXI RANK TURN RIGHT TO JOIN PRINCESS MAGOGO GUMEDE STREET WHICH BECOMES UMKHULUTSHANE STREET AND TURN LOADING AND OFFLOADING ALONG THE ROAD, TURN RIGHT ON THE RESEI OFFLOADING ALONG THE ROAD AND TURN BACK TO ULUNDI PLAZA TAXI R	TO JOIN RVOIR TA	P734 ROAD TO NDLOVANE HIGH SCHOOL ROAD.GO STRAIGHT, ANKS TOWARDS MHLAHLANE RESERVE LOADING AND
12.2	KZPRERC2797079 - ULUNDI TO MKHAZANA (LOCAL) FROM ULUNDI PLAZA TAXI RANK TURN RIGHT TO JOIN PRINCESS MAGOGO LOADING ALONG THE ROAD STRAIGHT AND PASS MAQHINGA HIGH SCHOO BACK TOWARDS WHITE UMFOLOZI BRIDGE TOWARDS KWAMJIBHA RESERV ROUTE.	L TURN I	RIGHT TOWARDS GODLUMKHONTO PRIMARY SCHOOL AND TURN
12.3	KZPRERC2797128 - ULUNDI TO UNIT A (LOCAL) FROM ULUNDI PLAZA TAXI RANK TURN RIGHT TO JOIN PRINCESS MAGOGO MNYAMANA ROAD TURN LEFT TO JOIN MFOLOZI STREET AND TURN BACK		
12.4	KZPRERC2797177 - ULUNDI TO UNIT C & D (LOCAL) FROM ULUNDI PLAZA TAXI RANK TURN RIGHT TO JOIN PRINCESS MAGOGO PASS UNIT C LOADING AND OFF LOADING ALONG THE ROAD PASS, PRINCE SECTION D AND TURN LEFT TO JOIN DR. DENNIS MADIDE STREET PROCEE THE ROAD TURN RIGHT TO JON F.T MDLALOSE STREET LOADING AND OFF USING THE SAME ROUTE.	DABULA	AMANZI SCHOOL TURN RIGHT TO JOIN KING SHAKA STREET TO EMTHONJANENI STREET LOADING AND OFF LOADING ALONG
12.5	KZPRERC2797226 - ULUNDI TO MASHONA (LOCAL) FROM ULUNDI PLAZA TAXI RANK TURN RIGHT TO JOIN PRINCESS MAGOGO LOADING ALONG THE ROAD, PASS MAHLABATHIN PRIMARY SCHOOL TURN PROCEED TO ST. FRANCIS HOSPITAL AND TURN BACK TO ULUNDI PLAZA T.	I RIGHT	TO JOIN P702 LOADING AND OFF LOADING ALONG THE ROAD
12.6	KZPRERC2797275 - ULUNDI TO NKONJENI (LOCAL) FROM ULUNDI PLAZA TAXI RANK TURN RIGHT TO JOIN PRINCESS MAGOGO JOIN P244MAYIWANE-MASHONA JUNCTION TURN RIGHT WITH D1721 TO NK PROCEED TO KWAPHINDANGENE RESERVE LOADING AND OFF LOADING AL LOADING ALONG THE ROAD, PROCEED WITH D1717 TO VEZUNYAWO AND RANK USING THE SAME ROUTE.	KONJENI LONG TH	HOSPITAL LOADING AND OFF LOADING ALONG THE ROAD HE ROAD, PROCEED TO KWANGILAZI STORE LOADING AND OFF
12.7	KZPRERC2797324 - ULUNDI TO NHLAZATSHE (LOCAL) FROM ULUNDI PLAZA TAXI RANK TURN RIGHT TO JOIN PRINCESS MAGOGO LEFT WITH P244 PROCEED TO MHLAHLANE RESERVE LOADING AND OFF LO NHLAZATSHE RESERVE LOADING AND OFF LOADING ALONG THE ROAD AN	DADING A	ALONG THE ROAD, PASS THWASANE HIGH SCHOOL PROCEED TO
12.8	KZPRERC2797373 - ULUNDI TO XOLO \ LOMO (LOCAL) FROM ULUNDI PLAZA TAXI RANK TURN RIGHT TO JOIN PRINCESS MAGOGO RIGHT TO JOIN P702 PROCEED AND PASS MASHONA, PASS ST FRANSIS, PA ROAD AND PROCEED TO XOLO LOADING AND OFF LOADING ALONG THE R ALONG THE ROAD AND TURN LEFT TO XASANA RESERVE LOADING AND OF LOMO RESERVE LOADING AND OFF LOADING ALONG THE ROAD, PROCEED PROCEED WITH P702 AND PASS LOMO CLINIC LOADING AND OFF LOADING WITHP702 LOADING AND OFF LOADING ALONG THE ROAD AND TURN BACK	ASS KWA OAD PR F LOADI TO ISIPI ALONG	IVUTHELA RESERVE, LOADING AND OFF LOADING ALONG THE OCEED TO ISPHIVA RESERVELLOMO LOADING AND OFF LOADING NG ALONG THE ROAD AND TURN BACK TO P702 PROCEED TO HIVA RESERVE LOADING AND OFF LOADING ALONG THE ROAD THE ROAD AND PASS MTHUNZIWOXOLO SCHOOL PROCEED
12.9	KZPRERC2797422 - ULUNDI TO NTANDAKUWELA (LOCAL). FROM ULUNDI PLAZA TAXI RANK TURN RIGHT TO JOIN PRINCESS MAGOGO RIGHT TO JOIN P702 AND PROCEED TO NTANDAKUWELA RESERVE LOADIN RESERVE LOADING AND OFF LOADING ALONG THE ROAD, PROCEED TO SA ALONG THE ROAD AND TURN BACK TO ULUNDI –PLAZA TAXI RANK USING T	IG AND C	OFF LOADING ALONG THE ROAD, PROCEED TO MANEKWANE NE RESERVE LOADING AND OFF LOADING AND OFF LOADING
12.10	KZPRERC2797471 - ULUNDI TO WELA (LOCAL) FROM ULUNDI-PLAZA TAXI RANK TURN RIGHT TO JOIN PRINCESS MAGOOG WITH P702 AND TURN RIGHT TO WELA RESERVE LOADING AND OFF LOADIN WITH SAME ROUTE TO ULUNDI-PLAZA TAXI RANK.		
12.11	KZPRERC2797520 - ULUNDI TO ZONDELA (LOCAL) FROM ULUNDI – PLAZA TAXI RANK TURN LEFT TO JOIN PRINCESS MAGOGO JOIN KING MPANDE STREET, PASS KING MAGEBA PUBLIC SCHOOL AND BAG		
12.12	KZPRERC2797569 - ULUNDI TO THOKOZA (LOCAL) FROM ULUNDI – PLAZA TAXI RANK TURN RIGHT TO JOIN PRINCESS MAGOG KING CETSHWAYO HIGHWAYP700 TURN RIGHT TOWARDS THENGISANGAY LOADING ALONG THE ROAD PROCEED TO THOKOZA RESERVE AND RETUR	E PRIMA	RY SCHOOL AND PASS THOKOZA STORE LOADING AND OFF
12.13	KZPRERC2797618 - ULUNDI TO EZIHLABENI (LOCAL) FROM ULUNDI-PLAZA TAXI RANK TURN RIGHT TO JOIN PRINCESS MAGOGO JOIN KING CETSHWAYO\P700 PASS ONDINI MUSEUM TURN LEFT TO NDAYII ULUNDI PLAZA TAXI RANK WITH SAME ROUTE.		



LGKZNG33-2022-NOV

REGION: ALL

KZPRERC2797667 - ULUNDI TO NHLUNGWANE (LOCAL)
FROM ULUNDI - PLAZA TAXI RANK TURN RIGHT TO JOIN PRINCESS MAGOGO AND TURN LEFT TO JOIN KING CETSHWAYO HIGHWAY \P700 PASS
NQUNQE PRIMARY SCHOOL, PASS MLABA TRIBAL AUTHORITY SCHOOL, TURN LEFT TO NTILINGWE RESERVE LOADING AND OFF LOADING ALONG
THE ROAD AND TURN BACK TO P700 TURN LEFT TO KWATHUTHU, PROCEED TO NKONJANE LOADING AND OFF LOADING ALONG THE ROAD, AND
TURN BACK TO P700, TURN LEFT TO NTABANKULU RESERVE LOADING AND OFF LOADING ALONG THE ROAD. TURN BACK TO P700 PROCEED TO
DINDI RESERVE WITH P700 LOADING AND OFF LOADING ALONG THE ROAD ,TURN RIGHT WITH D1702 TO NJOMELWANE RESERVE LOADING AND OFF
LOADING ALONG THE ROAD AND TURN BACK TO P700 PROCEED AND PASS NHLUNGWANE HIGH SCHOOL TURN LEFT TO ZILULWANE RESERVE
LOADING ALONG THE ROAD AND BACK TO P700 PROCEED AND TURN RIGHT WITH D1733 TO NOULWANE RESERVE LOADING AND OFF
LOADING ALONG THE ROAD AND BACK TO P700 PROCEED AND TURN LEFT WITH HLUSHWANA PRIMARY SCHOOL TO BHEKIMBAZO RESERVE AND
BACK TO ULUNDI-PLAZA TAXI RANK USING THE SAME ROUTE. 12.14

12.15 KZPRERC2797716 - ULUNDI TO OKHUKHO (LOCAL)

BACK TO ULUNDI-PLAZA TAXI RANK USING THE SAME ROUTE

FROM ULUNDI PLAZA TAXI RANK TURN RIGHT TO JOIN PRINCESS MAGOGO STREET, AND TURN LEFT TO JOIN KING DINIZULU HIGHWAY AND TURN LEFT TO KING CETSHWAYO\P700 PASS MGABABA RESERVE LOADING AND OFF LOADING ALONG THE ROAD PROCEED TO OKHUKHO MINE AND TURN BACK TO ULUNDI PLAZA TAXI RANK USING THE SAME ROUTE.

12.16

KZPRERC2797765 - ULUNDI TO DUMANENI (LOCAL) FROM ULUNDI PLAZA TAXI RANK TURN RIGHT TO JOIN PRINCESS MAGOGO STREET AND TURN LEFT TO KING CETSHWAYO\P700 AND TURN RIGHT TO DUMANENI RESERVE LOADING AND OFF LOADING ALONG THE ROAD PASS TSHENILOLWAZI SCHOOL PROCEED TO DUMANENI AND PASS KWAMAYISE STORE AND PROCEED TO EKUJULENI SCHOOL AND TURN BACK TO ULUNDI-PLAZA TAXI RANK USING THE SAME ROUTE

KZPRERC2797814 - ULUNDI TO HLOPHEKHULU (LOCAL) 12.17

FROM ULUNDI-PLAZA TAXI RANK TURN RIGHT TO PRINCESS MAGOGO STREET AND TURN LEFT TO KING DINIZULU HIGHWAY AND TURN LEFT TO KING CETSHWAYO AND TURN LEFT WITH D1700 PROCEED TO HLOPHEKHULU TURN RIGHT TO D1715 PASS KWAGIJIMA STORE AND TURN BACK AND TURN BACK AND TURN BACK AT HLOPHEKHULU RESERVE AND TURN BACK TO ULUNDI-PLAZA TAXI RANK USING THE SAME ROUTE.

12.18

KZPRERC2797863 - ULUNDI TO KWACEZA (LOCAL)
FROM ULUNDI PLAZA TAXI RANK ASSOCIATION TURN RIGHT TO JOIN PRINCESS MAGOGO STREET AND TURN RIGHT TO JOIN KING DINUZULU
HIGHWAY PROCEED TO JOIN P522,PROCEED TO MADAKA RESERVE LOADING AND OFF LOADING ALONG THE ROAD, PROCEED TO NDINDE RESERVE
LOADING AND OFF LOADING ALONG THE ROAD, PROCEED TO MAME RESERVE, LOADING AND OFF LOADING ALONG THE ROAD PROCEED WITH
P52/R66 AND TURN LEFT WITH P487 TO KWACEZA PROCEED TO PHANGODE RESERVE LOADING AND OFF LOADIND ALONG THE ROAD, PROCEED
TO EZIMFABENI RESERVE LOADING AND OFF LOADING ALONG THE ROAD, PROCEED ROAD, PROCEED TO DAMBA RESERVE LOADING AND OFF LOADING ALONG THE ROAD, PROCEED TO MILONGA RESERVE LOADING AND OFF LOADING AND HOSPITAL AND TURN BACK TO CEZA HOSPITAL, PROCEED TO MPHONGOZINI SCHOOL LOADING AND OFF LOADING ALONG THE ROAD AND BACK TO ULUNDI PLAZA TAXI RANK USING THE SAME ROUTE.

12.19

KZPRERC2797912 - ULUNDI TO ISITETEMUN IDLEBE (LOCAL)
FROM ULUNDI-TAXI RANK AND TURN RIGHT TO JOIN PRINCESS MAGOGO STREET AND TURN RIGHT TO JOIN KING DINIZULU HIGHWAY AND TURN
LEFT TO JOIN P244 AND PROCEED PASS NKONJENI AREA, AND PROCEED TO MHLAHLANE RESERVE AND TURN RIGHT TO JOIN P704 PROCEED TO
KWAMAHLEZA RESERVE AND TURN RIGHT TO JOIN 2292, PROCEED TO GOQO RESERVE, PROCEED TO KWANGENETSHENI RESERVE AND TURN BACK
TO JOIN P704, PROCEED AND PASS IDLEBE STORE AND TURN RIGHT TO D1718, PASS IDLEBE SCHOOL AND TURN RIGHT WITH 2293 PROCEED TO
OGODWENI RESERVE PROCEED TO D1718 AND TURN RIGHT WITH P704 PASS MWELASE PRIMARY SCHOOL PROCEED TO MLOVU RESERVE AND
TURN BACK WITH P704 AND TURN RIGHT WITH D1719 TO ISITETEMU RESERVE LOADING AND OFF LOADING ALONG THE ROAD AND TURN BACK TO
ULUNDI -PLAZA TAXI RANK USING THE SAME ROUTE.

12.20 KZPRERC2797961 - ULUNDI TO OSUTHU (LOCAL)

TO FROM ULUNDI PLAZA TAXI RANK TURN RIGHT TO JOIN PRINCESS MAGOGO STREET AND TURN RIGHT TO JOIN KING DINIZULU HIGHWAY PROCEED TO P522 PASS NDINDE RESERVE PROCEED PASS KWAMAME TURN LEFT WITH D1820 TO OSUTU RESERVE LOADING AND OFF LOADING ALONG THE ROAD PROCEED PASS SONKESHANA PRIMARY SCHOOL LOADING AND OFF LOADING ALONG THE ROAD ,PROCEED AND PASS OSUTHU SCHOOL LOADING AND OFF LOADING ALONG THE ROAD PROCEED AND PASS QUEEN KAMSWELI SCHOOL LOADING AND OFF LOADING ALONG THE ROAD AND PROCEED TO OSUTHU TAXI RANK LOADING AND OFF LOADING ALONG THE ROAD AND TURN BACK TO ULUNDI PLAZA TAXI RANK USING THE SAME ROUTE

12.21

KZPRERC2798010 - ULUNDI TO ESIGODIPHOLA (LOCAL)
FROM ULUNDI PLAZA TAXI RANK AND TURN RIGHT TO JOIN PRINCESS MAGOGO STREET AND TURN LEFT TO JOIN KING DINIZULU HIGHWAY AND
TURN RIGHT TO JOIN R34 LOADING AND OFF LOADING ALONG THE ROAD PROCEED AND PASS MAKHOSINI RESERVE AND TURN RIGHT TO
LANDULWAZI PRIMARY SCHOOL AND PROCEED TO ESIGODIPHOLA RESERVE LOADING AND OFF LOADING ALONG THE ROAD, PROCEED AND PASS
LANDULWAZI PRIMARY SCHOOL LOADING AND OFF LOADING ALONG THE ROAD AND TURN BACK TO ULUNDI PLAZA TAXI RANK USING THE SAME ROUTE DETAILED

KZPRERC2798059 - ULUNDI TO DENNY DALTON (LOCAL) FROM ULUNDI PLAZA TAXI RANK AND TURN RIGHT TO JOIN PRINCESS MAGOGO STREET AND TURN LEFT TO JOIN KING DINIZULU HIGHWAY PROCEED TO ULUNDI 19 WITH P52 AND TURN HIGHT TO JOIN PHINCESS MAGGIGS STREET AND TURN LEFT TO JOIN KING DINIZULU HIGHWAY
PROCEED TO ULUNDI 19 WITH P52 AND TURN RIGHT TO JOIN R34, PROCEED TO EMAKHOSINI RESERVE LOADING AND OFF LOADING ALLONG THE
PROCEED AND CROSS MAPHOMA BRIDGE PASS MPOFAZANA CRÈCHE PROCEED TO P47 AND TURN RIGHT TO DENNY DALTON PASS MDUMEZWENI
STORE LOADING AND OFF LOADING ALONG THE ROAD PROCEED AND TURN RIGHT WITH PASS BUHLEBELANGA SCHOOL LOADING AND OFF
LOADING ALONG THE ROAD AND TURN LEFT PASS MPUNGAMHLOPHE POLICE STATION LOADING AND OFF LOADING ALONG THE ROAD PASS
PENTECOSTAL CHURCH LOADING AND OFF LOADING ALONG THE ROAD PROCEED WITH D 3142 LOADING AND OFF LOADING ALONG THE ROAD AND TURN LEFT WITH D 3144 PROCEED TO EZIBOMVU RESERVE AND TURN BACK TO ULUNDI-PLAZA TAXI RANK USING THE SAME ROUTE

12.23

KZPRERC2798108 - ULUNDI TO BABANANGO (LOCAL DISTANCE)
FROM ULUNDI – PLAZA TAXI RANK AND TURN RIGHT TO JOIN PRINCESS MAGOGO STREET AND TURN LEFT TO JOIN KING DINIZULU HIGHWAY, AND
PROCEED TO ULUNDI 19 WITH R 66 TO JOIN R34 PASS EMAKHOSINI RESERVE AND TURN LEFT TO BABANANGO RESERVE WITH P432 LOADING AND
OFF LOADING ALONG THE ROAD PROCEED WITH P432 TO BABANAGO PASS KONINGSDAL FARM PROCEED AND CROSS MPEMBENI BRIDGE
PROCEED TO P250,LOADING AND OFF LOADING ALONG THE ROAD TURN RIGHT TO JOIN P48 PROCEED TO BABANANGO LOADING AND OFF LOADING ALONG THE ROAD, PASS BABANANGO VILLAGE PROCEED TO BABANANGO TAXI RANK AND TURN BACK TO ULUNDI -PLAZA TAXI RANK USING THE

KZPRERC2798157 - ULUNDI VIA KWACEZA TO VRYHEID (LONG DISTANCE) 12.24

FROM ULUNDI-PLAZA TAXI RANK TURN RIGHT TO JOIN PRINCESS MAGOGO STREET AND TURN RIGHT TO JOIN KING DINIZULU HIGHWAY PROCEED TO JOIN P522, PROCEED TO MADAKA RESERVE LOADING AND OFF LOADING ALONG THE ROAD, PROCEED TO NDINDE RESERVE LOADING AND OFF LOADING ALONG THE ROAD, PROCEED TO MAME RESERVE, LOADING AND OFF LOADING ALONG THE ROAD PROCEED WITH P522\ R66 AND TURN LOADING ALONG THE HOAD, PROCEED TO MAME RESERVE, LOADING AND OFF LOADING ALONG THE HOAD PROCEED WITH P522/1466 AND TURN LEFT TO KWA-CEZA PROCEED TO PHANGODE RESERVE, LOADING AND OFF LOADING ALONG THE ROAD, PROCEED TO EZIMFABENI RESERVE, LOADING AND OFF LOADING ALONG THE ROAD, PROCEED TO DAMBA RESERVE LOADING ALONG THE ROAD, PROCEED TO DAMBA RESERVE LOADING AND OFF LOADING ALONG THE ROAD, PROCEED TO NHLONGA RESERVE LOADING AND OFF LOADING ALONG THE ROAD, PROCEED TO KWA-BRUSH RESERVE LOADING AND OFF LOADING AND TURN BACK TO KWADUVELA USING THE SAME ROUTE.

12.25



GAZETTE LGKZNG33-2022-NOV

12.26	KZPRERC2798304 - ULUNDI TO DUNDEE (LONG DISTANCE) FROM ULUNDI TAXI RANK TURN RIGHT TO JOIN PRINCESS MAGOGO AND TURN LEFT TO JOIN KING DINIZULU HIGHWAY JOIN R66, PROCEED TO ULUNDII9 AND TURN RIGHT TO JOIN R34 PROCEED AND TURN LEFT TO JOIN R33, TURN LEFT AND PROCEED WITH R33 TO DUNDEE AND TURN RIGHT TAXI RANK. OFFLOAD AND LOAD PASSENGERS BACK TO ULUNDI USING THE SAME ROUTE.
12.27 KZPRERC2798353 - ULUNDI TO NEWCASTLE (LONG DISTANCE) FROM ULUNDI PLAZA TAXI RANK TURN RIGHT TO JOIN PRINCESS MAGOGO TURN LEFT TO JOIN KING DINUZULU HIGHWAY JOIN R66 TURN I JOIN R34 PROCEED AND TURN LEFT TO JOIN R 33 AND TURN LEFT PROCEED AND TURN RIGHT AT BLOOD RIVER INTERSECTION, PROCEEL LEFT TO JOIN P483 TURN LEFT TO JOIN N11 TURN RIGHT TO JOIN ALLEN STREET JOIN MURCHISON STREET AND TURN TO NEWCASTLE TA USING VOORTREKKER STREET DROP PASSENGERS, PICK UP PASSENGERS AND RETURN TO ULUNDI USING THE SAME ROUTE.	
12.28	KZPRERC2798402 - ULUNDI TO LADYSMITH (LONG DISTANCE) FROM ULUNDI TAXI RANK TURN RIGHT TO JOIN PRINCESS MAGOGO STREET, TURN LEFT TO JOIN KING DINUZULU HIGHWAY, PROCEED TO ULUNDI 19 TURN RIGHT TO JOIN R34, PROCEED TO R33, PROCEED TO DUNDEE PROCEED TO R602, PROCEED TO N11 BECOMING NEWCASTLE ROAD, PROCEED TO LADYSMITH TAXI RANK ON QUEEN STREET OFF LOADING AND LOADING AND BACK TO ULUNDI USING THE SAME ROUTE.
12.29	KZPRERC2798206 - ULUNDI VIA KWADUVELA TO JOHANNESBURG (LONG DISTANCE) FROM ULUNDI TAXI RANK TURN RIGHT TO JOIN PRINCESS MAGOGO STREET AND TURN RIGHT TO JOIN KING DINIZULU HIGHWAY AND TURN LEFT TO JOIN P522 PROCEED TO MADAKA RESERVE, PROCEED TO MAME RESERVE, PROCEED WITH P522/R66 AND TURN LEFT TO P487 TO KWACEZA PROCEED TO PHANGODE RESERVE, PROCEED TO EZIMFABENI RESERVE, PROCEED TO DLABANE RESERVE PROCEED, TO DAMBA RESERVE PROCEED TO NHLONGA RESERVE, PROCEED TO KWABRUSH RESERVE, TURN WITH D1722 TO RESERVE, PROCEED TO KWADUVELA RESERVE PROCEED TO THULASIZWECEZA HOSPITAL, PROCEED TO MHONGOZINI SCHOOL PROCEED TO KWADUVELA LOADING PROCEED TO P487, TURN RIGHT TO JOIN R34, AND TURN RIGHT TOWARDS VRYHEID, AND TURN LEFT TO JOIN R33 TURN RIGHT PROCEED TO JOIN N11 PROCEED TO VOLKRUST PROCEED TO R23, PROCEED TO N3, PROCEED TO M2 PROCEED TO JOIN RISSIK STREET PROCEED TO PARK CITY RANK, LOADING AND OFF LOADING ALONG THE ROAD AND TURN BACK TO ULUNDI USING THE SAME ROUTE.



LGKZNG33-2022-NOV

1)	Application Number: APP0142975	2)	Gazette Number: LGKZNG33-2022-NOV
3)	Applicant: B MLOTSHWA ID NO. 7205135338083 Association: MAHLABATHINI-ULUNDI TRANS. ASSOCIATION	4)	Applicant Address: P. O. BOX 50261 ULUNDI 3838
5)	Existing Licence Holder: NOT APPLICABLE ID NO. NOT APPLICABLE	6)	Existing Licence Holder Address: NOT APPLICABLE
7)	Type of application: ADD AUTHORISATIONS/ROUTES	8)	Operating Licence Number: LGKZN0803001365
9)	Vehicle Type: MINIBUS	10)	1 X 15 (SEATED) + 0 (STANDING)
11)	Region: ZULULAND		
12.1	KZPRERC2797030 - ULUNDI TO MABEDLANA (LOCAL) FROM ULUNDI PLAZA TAXI RANK TURN RIGHT TO JOIN PRINCESS MAGOGO GUMEDE STREET WHICH BECOMES UMKHULUTSHANE STREET AND TURN ' LOADING AND OFFLOADING ALONG THE ROAD, TURN RIGHT ON THE RESEF OFFLOADING ALONG THE ROAD AND TURN BACK TO ULUNDI PLAZA TAXI RA	TO JOIN RVOIR TA	P734 ROAD TO NDLOVANE HIGH SCHOOL ROAD.GO STRAIGHT, ANKS TOWARDS MHLAHLANE RESERVE LOADING AND
12.2	KZPRERC2797079 - ULUNDI TO MKHAZANA (LOCAL) FROM ULUNDI PLAZA TAXI RANK TURN RIGHT TO JOIN PRINCESS MAGOGO LOADING ALONG THE ROAD STRAIGHT AND PASS MAQHINGA HIGH SCHOOI BACK TOWARDS WHITE UMFOLOZI BRIDGE TOWARDS KWAMJIBHA RESERV ROUTE.	L TURN F	RIGHT TOWARDS GODLUMKHONTO PRIMARY SCHOOL AND TURN
12.3	KZPRERC2797128 - ULUNDI TO UNIT A (LOCAL) FROM ULUNDI PLAZA TAXI RANK TURN RIGHT TO JOIN PRINCESS MAGOGO MNYAMANA ROAD TURN LEFT TO JOIN MFOLOZI STREET AND TURN BACK T		
12.4	KZPRERC2797177 - ULUNDI TO UNIT C & D (LOCAL) FROM ULUNDI PLAZA TAXI RANK TURN RIGHT TO JOIN PRINCESS MAGOGO PASS UNIT C LOADING AND OFF LOADING ALONG THE ROAD PASS, PRINCE SECTION D AND TURN LEFT TO JOIN DR. DENNIS MADIDE STREET PROCEEI THE ROAD TURN RIGHT TO JON F.T MDLALOSE STREET LOADING AND OFF USING THE SAME ROUTE.	DABULA DING TO	AMANZI SCHOOL TURN RIGHT TO JOIN KING SHAKA STREET TO EMTHONJANENI STREET LOADING AND OFF LOADING ALONG
12.5	KZPRERC2797226 - ULUNDI TO MASHONA (LOCAL) FROM ULUNDI PLAZA TAXI RANK TURN RIGHT TO JOIN PRINCESS MAGOGO LOADING ALONG THE ROAD, PASS MAHLABATHINI PRIMARY SCHOOL TURN PROCEED TO ST. FRANCIS HOSPITAL AND TURN BACK TO ULUNDI PLAZA TA	RIGHT 1	TO JOIN P702 LOADING AND OFF LOADING ALONG THE ROAD
12.6	KZPRERC2797275 - ULUNDI TO NKONJENI (LOCAL) FROM ULUNDI PLAZA TAXI RANK TURN RIGHT TO JOIN PRINCESS MAGOGO JOIN P244·MAYIWANE-MASHONA JUNCTION TURN RIGHT WITH D1721 TO NK PROCEED TO KWAPHINDANGENE RESERVE LOADING AND OFF LOADING AL LOADING ALONG THE ROAD, PROCEED WITH D1717 TO VEZUNYAWO AND RANK USING THE SAME ROUTE.	ONJENI ONG TH	HOSPITAL LOADING AND OFF LOADING ALONG THE ROAD IE ROAD, PROCEED TO KWANGILAZI STORE LOADING AND OFF
12.7	KZPRERC2797324 - ULUNDI TO NHLAZATSHE (LOCAL) FROM ULUNDI PLAZA TAXI RANK TURN RIGHT TO JOIN PRINCESS MAGOGO LEFT WITH P244 PROCEED TO MHLAHLANE RESERVE LOADING AND OFF LO NHLAZATSHE RESERVE LOADING AND OFF LOADING ALONG THE ROAD ANI	DADING A	ALONG THE ROAD, PASS THWASANE HIGH SCHOOL PROCEED TO
12.8	KZPRERC2797373 - ULUNDI TO XOLO \ LOMO (LOCAL) FROM ULUNDI PLAZA TAXI RANK TURN RIGHT TO JOIN PRINCESS MAGOGO RIGHT TO JOIN P702 PROCEED AND PASS MASHONA, PASS ST FRANSIS, PA ROAD AND PROCEED TO XOLO LOADING AND OFF LOADING ALONG THE RO ALONG THE ROAD AND TURN LEFT TO XASANA RESERVE LOADING AND OF LOMO RESERVE LOADING AND OFF LOADING ALONG THE ROAD, PROCEED PROCEED WITH P702 AND PASS LOMO CLINIC LOADING AND OFF LOADING WITHP702 LOADING AND OFF LOADING ALONG THE ROAD AND TURN BACK	SS KWA DAD PR F LOADI TO ISIPI ALONG	VUTHELA RESERVE, LOADING AND OFF LOADING ALONG THE OCEED TO ISPHIVA RESERVE/LOMO LOADING AND OFF LOADING NG ALONG THE ROAD.AND TURN BACK TO P702 PROCEED TO HIVA RESERVE LOADING AND OFF LOADING ALONG THE ROAD THE ROAD AND PASS MTHUNZIWOXOLO SCHOOL PROCEED
12.9	KZPRERC2797422 - ULUNDI TO NTANDAKUWELA (LOCAL). FROM ULUNDI PLAZA TAXI RANK TURN RIGHT TO JOIN PRINCESS MAGOGO RIGHT TO JOIN P702 AND PROCEED TO NTANDAKUWELA RESERVE LOADIN RESERVE LOADING AND OFF LOADING ALONG THE ROAD, PROCEED TO SA ALONG THE ROAD AND TURN BACK TO ULUNDI –PLAZA TAXI RANK USING T	g and c Ngoyan	OFF LOADING ALONG THE ROAD, PROCEED TO MANEKWANE NE RESERVE LOADING AND OFF LOADING AND OFF LOADING
12.10	KZPRERC2797471 - ULUNDI TO WELA (LOCAL) FROM ULUNDI-PLAZA TAXI RANK TURN RIGHT TO JOIN PRINCESS MAGOOG WITH P702 AND TURN RIGHT TO WELA RESERVE LOADING AND OFF LOADIN WITH SAME ROUTE TO ULUNDI-PLAZA TAXI RANK.		
12.11	KZPRERC2797520 - ULUNDI TO ZONDELA (LOCAL) FROM ULUNDI – PLAZA TAXI RANK TURN LEFT TO JOIN PRINCESS MAGOGO JOIN KING MPANDE STREET, PASS KING MAGEBA PUBLIC SCHOOL AND BAC		
12.12	KZPRERC2797569 - ULUNDI TO THOKOZA (LOCAL) FROM ULUNDI – PLAZA TAXI RANK TURN RIGHT TO JOIN PRINCESS MAGOG KING CETSHWAYO HIGHWAYP700 TURN RIGHT TOWARDS THENGISANGAY LOADING ALONG THE ROAD PROCEED TO THOKOZA RESERVE AND RETURI	E PRIMA	RY SCHOOL AND PASS THOKOZA STORE LOADING AND OFF
12.13	KZPRERC2797618 - ULUNDI TO EZIHLABENI (LOCAL) FROM ULUNDI-PLAZA TAXI RANK TURN RIGHT TO JOIN PRINCESS MAGOGO JOIN KING CETSHWAYO)P700 PASS ONDINI MUSEUM TURN LEFT TO NDAYIN ULUNDI PLAZA TAXI RANK WITH SAME ROUTE.		



LGKZNG33-2022-NOV

REGION: ALL

12.14

KZPRERC2797667 - ULUNDI TO NHLUNGWANE (LOCAL)
FROM ULUNDI - PLAZA TAXI RANK TURN RIGHT TO JOIN PRINCESS MAGOGO AND TURN LEFT TO JOIN KING CETSHWAYO HIGHWAY \P700 PASS
NQUNQE PRIMARY SCHOOL, PASS MLABA TRIBAL AUTHORITY SCHOOL, TURN LEFT TO NTILINGWE RESERVE LOADING AND OFF LOADING ALONG
THE ROAD AND TURN BACK TO P700 TURN LEFT TO KWATHUTHU, PROCEED TO NKONJANE LOADING AND OFF LOADING ALONG THE ROAD, AND
TURN BACK TO P700, TURN LEFT TO NTABANKULU RESERVE LOADING AND OFF LOADING ALONG THE ROAD. TURN BACK TO P700 PROCEED TO
DINDI RESERVE WITH P700 LOADING AND OFF LOADING ALONG THE ROAD, TURN RIGHT WITH D1702 TO NJOMELWANE RESERVE LOADING AND OFF
LOADING ALONG THE ROAD AND TURN BACK TO P700 PROCEED AND PASS NHLUNGWANE HIGH SCHOOL TURN LEFT TO ZILULWANE RESERVE
LOADING ALONG THE ROAD AND BACK TO P700 PROCEED AND TURN RIGHT WITH D1733 TO NOULWANE RESERVE LOADING AND OFF
LOADING ALONG THE ROAD AND BACK TO P700 PROCEED AND TURN LEFT WITH HLUSHWANA PRIMARY SCHOOL TO BHEKIMBAZO RESERVE AND
BACK TO ULUNDI-PLAZA TAXI RANK USING THE SAME ROUTE. BACK TO ULUNDI-PLAZA TAXI RANK USING THE SAME ROUTE

12.15 KZPRERC2797716 - ULUNDI TO OKHUKHO (LOCAL)

FROM ULUNDI PLAZA TAXI RANK TURN RIGHT TO JOIN PRINCESS MAGOGO STREET, AND TURN LEFT TO JOIN KING DINIZULU HIGHWAY AND TURN LEFT TO KING CETSHWAYO\P700 PASS MGABABA RESERVE LOADING AND OFF LOADING ALONG THE ROAD PROCEED TO OKHUKHO MINE AND TURN BACK TO ULUNDI PLAZA TAXI RANK USING THE SAME ROUTE.

12.16

KZPRERC2797765 - ULUNDI TO DUMANENI (LOCAL) FROM ULUNDI PLAZA TAXI RANK TURN RIGHT TO JOIN PRINCESS MAGOGO STREET AND TURN LEFT TO KING CETSHWAYO\P700 AND TURN RIGHT TO DUMANENI RESERVE LOADING AND OFF LOADING ALONG THE ROAD PASS TSHENILOLWAZI SCHOOL PROCEED TO DUMANENI AND PASS KWAMAYISE STORE AND PROCEED TO EKUJULENI SCHOOL AND TURN BACK TO ULUNDI-PLAZA TAXI RANK USING THE SAME ROUTE

12.17 KZPRERC2797814 - ULUNDI TO HLOPHEKHULU (LOCAL)

FROM ULUNDI-PLAZA TAXI RANK TURN RIGHT TO PRINCESS MAGOGO STREET AND TURN LEFT TO KING DINIZULU HIGHWAY AND TURN LEFT TO KING CETSHWAYO AND TURN LEFT WITH D1700 PROCEED TO HLOPHEKHULU TURN RIGHT TO D1715 PASS KWAGIJIMA STORE AND TURN BACK AND TURN BACK AND TURN BACK AT HLOPHEKHULU RESERVE AND TURN BACK TO ULUNDI-PLAZA TAXI RANK USING THE SAME ROUTE.

12.18

KZPRERC2797863 - ULUNDI TO KWACEZA (LOCAL)
FROM ULUNDI PLAZA TAXI RANK ASSOCIATION TURN RIGHT TO JOIN PRINCESS MAGOGO STREET AND TURN RIGHT TO JOIN KING DINUZULU
HIGHWAY PROCEED TO JOIN P522,PROCEED TO MADAKA RESERVE LOADING AND OFF LOADING ALONG THE ROAD, PROCEED TO NDINDE RESERVE
LOADING AND OFF LOADING ALONG THE ROAD, PROCEED TO MAME RESERVE, LOADING AND OFF LOADING ALONG THE ROAD PROCEED WITH
P52/R66 AND TURN LEFT WITH P487 TO KWACEZA PROCEED TO PHANGODE RESERVE LOADING AND OFF LOADIND ALONG THE ROAD, PROCEED
TO EZIMFABENI RESERVE LOADING AND OFF LOADING ALONG THE ROAD, PROCEED ROAD, PROCEED TO DAMBA RESERVE LOADING AND OFF LOADING ALONG THE ROAD, PROCEED TO MILONGA RESERVE LOADING AND OFF LOADING AND HOSPITAL AND TURN BACK TO CEZA HOSPITAL, PROCEED TO MPHONGOZINI SCHOOL LOADING AND OFF LOADING ALONG THE ROAD AND BACK TO ULUNDI PLAZA TAXI RANK USING THE SAME ROUTE.

12.19

KZPRERC2797912 - ULUNDI TO ISITETEMUN IDLEBE (LOCAL)
FROM ULUNDI-TAXI RANK AND TURN RIGHT TO JOIN PRINCESS MAGOGO STREET AND TURN RIGHT TO JOIN KING DINIZULU HIGHWAY AND TURN
LEFT TO JOIN P244 AND PROCEED PASS NKONJENI AREA, AND PROCEED TO MHLAHLANE RESERVE AND TURN RIGHT TO JOIN P704 PROCEED TO
KWAMAHLEZA RESERVE AND TURN RIGHT TO JOIN 2292, PROCEED TO GOQO RESERVE, PROCEED TO KWANGENETSHENI RESERVE AND TURN BACK
TO JOIN P704, PROCEED AND PASS IDLEBE STORE AND TURN RIGHT TO D1718, PASS IDLEBE SCHOOL AND TURN RIGHT WITH 2293 PROCEED TO
OGODWENI RESERVE PROCEED TO D1718 AND TURN RIGHT WITH P704 PASS MWELASE PRIMARY SCHOOL PROCEED TO MLOVU RESERVE AND
TURN BACK WITH P704 AND TURN RIGHT WITH D1719 TO ISITETEMU RESERVE LOADING AND OFF LOADING ALONG THE ROAD AND TURN BACK TO
ULUNDI -PLAZA TAXI RANK USING THE SAME ROUTE.

12.20 KZPRERC2797961 - ULUNDI TO OSUTHU (LOCAL)

TO FROM ULUNDI PLAZA TAXI RANK TURN RIGHT TO JOIN PRINCESS MAGOGO STREET AND TURN RIGHT TO JOIN KING DINIZULU HIGHWAY PROCEED TO P522 PASS NDINDE RESERVE PROCEED PASS KWAMAME TURN LEFT WITH D1820 TO OSUTU RESERVE LOADING AND OFF LOADING ALONG THE ROAD PROCEED PASS SONKESHANA PRIMARY SCHOOL LOADING AND OFF LOADING ALONG THE ROAD ,PROCEED AND PASS OSUTHU SCHOOL LOADING AND OFF LOADING ALONG THE ROAD PROCEED AND PASS QUEEN KAMSWELI SCHOOL LOADING AND OFF LOADING ALONG THE ROAD AND PROCEED TO OSUTHU TAXI RANK LOADING AND OFF LOADING ALONG THE ROAD AND TURN BACK TO ULUNDI PLAZA TAXI RANK USING THE SAME ROUTE

12.21

KZPRERC2798010 - ULUNDI TO ESIGODIPHOLA (LOCAL)
FROM ULUNDI PLAZA TAXI RANK AND TURN RIGHT TO JOIN PRINCESS MAGOGO STREET AND TURN LEFT TO JOIN KING DINIZULU HIGHWAY AND
TURN RIGHT TO JOIN R34 LOADING AND OFF LOADING ALONG THE ROAD PROCEED AND PASS MAKHOSINI RESERVE AND TURN RIGHT TO
LANDULWAZI PRIMARY SCHOOL AND PROCEED TO ESIGODIPHOLA RESERVE LOADING AND OFF LOADING ALONG THE ROAD, PROCEED AND PASS
LANDULWAZI PRIMARY SCHOOL LOADING AND OFF LOADING ALONG THE ROAD AND TURN BACK TO ULUNDI PLAZA TAXI RANK USING THE SAME ROUTE DETAILED

KZPRERC2798059 - ULUNDI TO DENNY DALTON (LOCAL) FROM ULUNDI PLAZA TAXI RANK AND TURN RIGHT TO JOIN PRINCESS MAGOGO STREET AND TURN LEFT TO JOIN KING DINIZULU HIGHWAY PROCEED TO ULUNDI 19 WITH P52 AND TURN HIGHT TO JOIN PHINCESS MAGGIGS STREET AND TURN LEFT TO JOIN KING DINIZULU HIGHWAY
PROCEED TO ULUNDI 19 WITH P52 AND TURN RIGHT TO JOIN R34, PROCEED TO EMAKHOSINI RESERVE LOADING AND OFF LOADING ALLONG THE
PROCEED AND CROSS MAPHOMA BRIDGE PASS MPOFAZANA CRÈCHE PROCEED TO P47 AND TURN RIGHT TO DENNY DALTON PASS MDUMEZWENI
STORE LOADING AND OFF LOADING ALONG THE ROAD PROCEED AND TURN RIGHT WITH PASS BUHLEBELANGA SCHOOL LOADING AND OFF
LOADING ALONG THE ROAD AND TURN LEFT PASS MPUNGAMHLOPHE POLICE STATION LOADING AND OFF LOADING ALONG THE ROAD PASS
PENTECOSTAL CHURCH LOADING AND OFF LOADING ALONG THE ROAD PROCEED WITH D 3142 LOADING AND OFF LOADING ALONG THE ROAD AND TURN LEFT WITH D 3144 PROCEED TO EZIBOMVU RESERVE AND TURN BACK TO ULUNDI-PLAZA TAXI RANK USING THE SAME ROUTE

12.23

KZPRERC2798108 - ULUNDI TO BABANANGO (LOCAL DISTANCE)
FROM ULUNDI – PLAZA TAXI RANK AND TURN RIGHT TO JOIN PRINCESS MAGOGO STREET AND TURN LEFT TO JOIN KING DINIZULU HIGHWAY, AND
PROCEED TO ULUNDI 19 WITH R 66 TO JOIN R34 PASS EMAKHOSINI RESERVE AND TURN LEFT TO BABANANGO RESERVE WITH P432 LOADING AND
OFF LOADING ALONG THE ROAD PROCEED WITH P432 TO BABANAGO PASS KONINGSDAL FARM PROCEED AND CROSS MPEMBENI BRIDGE
PROCEED TO P250,LOADING AND OFF LOADING ALONG THE ROAD TURN RIGHT TO JOIN P48 PROCEED TO BABANANGO LOADING AND OFF LOADING ALONG THE ROAD, PASS BABANANGO VILLAGE PROCEED TO BABANANGO TAXI RANK AND TURN BACK TO ULUNDI -PLAZA TAXI RANK USING THE

KZPRERC2798157 - ULUNDI VIA KWACEZA TO VRYHEID (LONG DISTANCE) 12.24

FROM ULUNDI-PLAZA TAXI RANK TURN RIGHT TO JOIN PRINCESS MAGOGO STREET AND TURN RIGHT TO JOIN KING DINIZULU HIGHWAY PROCEED TO JOIN P522, PROCEED TO MADAKA RESERVE LOADING AND OFF LOADING ALONG THE ROAD, PROCEED TO NDINDE RESERVE LOADING AND OFF LOADING ALONG THE ROAD, PROCEED TO MAME RESERVE, LOADING AND OFF LOADING ALONG THE ROAD PROCEED WITH P522\ R66 AND TURN LOADING ALONG THE HOAD, PROCEED TO MAME RESERVE, LOADING AND OFF LOADING ALONG THE HOAD PROCEED WITH P522/1466 AND TURN LEFT TO KWA-CEZA PROCEED TO PHANGODE RESERVE, LOADING AND OFF LOADING ALONG THE ROAD, PROCEED TO EZIMFABENI RESERVE, LOADING AND OFF LOADING ALONG THE ROAD, PROCEED TO DAMBA RESERVE LOADING ALONG THE ROAD, PROCEED TO DAMBA RESERVE LOADING AND OFF LOADING ALONG THE ROAD, PROCEED TO NHLONGA RESERVE LOADING AND OFF LOADING ALONG THE ROAD, PROCEED TO KWA-BRUSH RESERVE LOADING AND OFF LOADING AND TURN BACK TO KWADUVELA USING THE SAME ROUTE.

12.25



LGKZNG33-2022-NOV

12	.26	KZPRERC2798304 - ULUNDI TO DUNDEE (LONG DISTANCE) FROM ULUNDI TAXI RANK TURN RIGHT TO JOIN PRINCESS MAGOGO AND TURN LEFT TO JOIN KING DINIZULU HIGHWAY JOIN R66, PROCEED TO ULUNDI19 AND TURN RIGHT TO JOIN R34 PROCEED AND TURN LEFT TO JOIN R33, TURN LEFT AND PROCEED WITH R33 TO DUNDEE AND TURN RIGHT TAXI RANK. OFFLOAD AND LOAD PASSENGERS BACK TO ULUNDI USING THE SAME ROUTE.
12	.27	KZPRERC2798353 - ULUNDI TO NEWCASTLE (LONG DISTANCE) FROM ULUNDI PLAZA TAXI RANK TURN RIGHT TO JOIN PRINCESS MAGOGO TURN LEFT TO JOIN KING DINUZULU HIGHWAY JOIN R66 TURN RIGHT TO JOIN R34 PROCEED AND TURN LEFT TO JOIN R 33 AND TURN LEFT PROCEED AND TURN RIGHT AT BLOOD RIVER INTERSECTION, PROCEED TURN LEFT TO JOIN P483 TURN LEFT TO JOIN N11 TURN RIGHT TO JOIN ALLEN STREET JOIN MURCHISON STREET AND TURN TO NEWCASTLE TAXI RANK USING VOORTREKKER STREET DROP PASSENGERS, PICK UP PASSENGERS AND RETURN TO ULUNDI USING THE SAME ROUTE.
12	12.28 KZPRERC2798402 - ULUNDI TO LADYSMITH (LONG DISTANCE) FROM ULUNDI TAXI RANK TURN RIGHT TO JOIN PRINCESS MAGOGO STREET, TURN LEFT TO JOIN KING DINUZULU HIGHWAY, PROCEED T 19 TURN RIGHT TO JOIN R34, PROCEED TO R33, PROCEED TO DUNDEE PROCEED TO R602, PROCEED TO N11 BECOMING NEWCASTLE ROA PROCEED TO LADYSMITH TAXI RANK ON QUEEN STREET OFF LOADING AND LOADING AND BACK TO ULUNDI USING THE SAME ROUTE.	
12	.29	KZPRERC2798206 - ULUNDI VIA KWADUVELA TO JOHANNESBURG (LONG DISTANCE) FROM ULUNDI TAXI RANK TURN RIGHT TO JOIN PRINCESS MAGOGO STREET AND TURN RIGHT TO JOIN KING DINIZULU HIGHWAY AND TURN LEFT TO JOIN P522 PROCEED TO MADAKA RESERVE, PROCEED TO MAME RESERVE, PROCEED WITH P522/R66 AND TURN LEFT TO P487 TO KWACEZA PROCEED TO PHANGODE RESERVE, PROCEED TO EZIMFABENI RESERVE, PROCEED TO DLABANE RESERVE PROCEED, TO DAMBA RESERVE PROCEED TO NHLONGA RESERVE, PROCEED TO KWABRUSH RESERVE, TURN WITH D1722 TO RESERVE, PROCEED TO KWADUVELA RESERVE PROCEED TO THULASIZWEVCEZA HOSPITAL, PROCEED TO MONGOZINI SCHOOL PROCEED TO KWADUVELA LOADING PROCEED TO 4487, TURN RIGHT TO JOIN R34, AND TURN RIGHT TOWARDS VRYHEID, AND TURN LEFT TO JOIN R33 TURN RIGHT PROCEED TO JOIN N11 PROCEED TO VOLKRUST PROCEED TO R23, PROCEED TO N3, PROCEED TO M2 PROCEED TO JOIN RISSIK STREET PROCEED TO PARK CITY RANK, LOADING AND OFF LOADING ALONG THE ROAD AND TURN BACK TO ULUNDI USING THE SAME ROUTE.



LGKZNG33-2022-NOV

	Province of KwaZulu-Natal		REGION. ALL
1)	Application Number: APP0142977	2)	Gazette Number: LGKZNG33-2022-NOV
3)	Applicant: MW BUTHELEZI ID NO. 5702235299084 Association: MAHLABATHINI-ULUNDI TRANS. ASSOCIATION	4)	Applicant Address: P.O BOX 586 ULUNDI
5)	Existing Licence Holder: NOT APPLICABLE ID NO. NOT APPLICABLE	6)	Sass Existing Licence Holder Address: NOT APPLICABLE
7)	Type of application: ADD AUTHORISATIONS/ROUTES	0)	Operating Licence Number: LGKZN0803000366
7) 9)	Vehicle Type: MINIBUS	8) 10)	1 X 13 (SEATED) + 0 (STANDING)
11)	Region: ZULULAND	10)	(02.1125) (0.111121110)
12.1	KZPRERC2797030 - ULUNDI TO MABEDLANA (LOCAL) FROM ULUNDI PLAZA TAXI RANK TURN RIGHT TO JOIN PRINCESS MAG GUMEDE STREET WHICH BECOMES UMKHULUTSHANE STREET AND T LOADING AND OFFLOADING ALONG THE ROAD, TURN RIGHT ON THE F OFFLOADING ALONG THE ROAD AND TURN BACK TO ULUNDI PLAZA TA	URN TO JOIN RESERVOIR T <i>I</i>	P734 ROAD TO NDLOVANE HIGH SCHOOL ROAD.GO STRAIGHT, ANKS TOWARDS MHLAHLANE RESERVE LOADING AND
12.2	KZPRERC2797079 - ULUNDI TO MKHAZANA (LOCAL) FROM ULUNDI PLAZA TAXI RANK TURN RIGHT TO JOIN PRINCESS MAG LOADING ALONG THE ROAD STRAIGHT AND PASS MAQHINGA HIGH SC BACK TOWARDS WHITE UMFOLOZI BRIDGE TOWARDS KWAMJIBHA RE ROUTE.	CHOOL TURN F	RIGHT TOWARDS GODLUMKHONTO PRIMARY SCHOOL AND TURN
12.3	KZPRERC2797128 - ULUNDI TO UNIT A (LOCAL) FROM ULUNDI PLAZA TAXI RANK TURN RIGHT TO JOIN PRINCESS MAG MNYAMANA ROAD TURN LEFT TO JOIN MFOLOZI STREET AND TURN B.		
12.4	KZPRERC2797177 - ULUNDI TO UNIT C & D (LOCAL) FROM ULUNDI PLAZA TAXI RANK TURN RIGHT TO JOIN PRINCESS MAG PASS UNIT C LOADING AND OFF LOADING ALONG THE ROAD PASS, PF SECTION D AND TURN LEFT TO JOIN DR. DENNIS MADIDE STREET PRO THE ROAD TURN RIGHT TO JON F.T MDLALOSE STREET LOADING AND USING THE SAME ROUTE.	RINCE DABULA DCEEDING TO	MANZI SCHOOL TURN RIGHT TO JOIN KING SHAKA STREET TO EMTHONJANENI STREET LOADING AND OFF LOADING ALONG
12.5	KZPRERC2797226 - ULUNDI TO MASHONA (LOCAL) FROM ULUNDI PLAZA TAXI RANK TURN RIGHT TO JOIN PRINCESS MAG LOADING ALONG THE ROAD, PASS MAHLABATHINI PRIMARY SCHOOL PROCEED TO ST. FRANCIS HOSPITAL AND TURN BACK TO ULUNDI PLA	TURN RIGHT 1	TO JOIN P702 LOADING AND OFF LOADING ALONG THE ROAD
12.6	KZPRERC2797275 - ULUNDI TO NKONJENI (LOCAL) FROM ULUNDI PLAZA TAXI RANK TURN RIGHT TO JOIN PRINCESS MAG JOIN P244/MAYIWANE-MASHONA JUNCTION TURN RIGHT WITH D1721 * PROCEED TO KWAPHINDANGENE RESERVE LOADING AND OFF LOADI LOADING ALONG THE ROAD, PROCEED WITH D1717 TO VEZUNYAWO A RANK USING THE SAME ROUTE.	TO NKONJENI NG ALONG TH	HOSPITAL LOADING AND OFF LOADING ALONG THE ROAD IE ROAD, PROCEED TO KWANGILAZI STORE LOADING AND OFF
12.7	KZPRERC2797373 - ULUNDI TO XOLO \ LOMO (LOCAL) FROM ULUNDI PLAZA TAXI RANK TURN RIGHT TO JOIN PRINCESS MAG RIGHT TO JOIN PROZ PROCEED AND PASS MASHONA, PASS ST FRANS ROAD AND PROCEED TO XOLO LOADING AND OFF LOADING ALONG TALONG THE ROAD AND TURN LEFT TO XASANA RESERVE LOADING AN LOMO RESERVE LOADING AND OFF LOADING ALONG THE ROAD, PROCEED WITH P702 AND PASS LOMO CLINIC LOADING AND OFF LOAD WITHP702 LOADING AND OFF LOADING ALONG THE ROAD AND TURN	IS, PASS KWA HE ROAD PR ND OFF LOADI CEED TO ISIPI DING ALONG	VUTHELA RESERVE, LOADING AND OFF LOADING ALONG THE OCEED TO ISPHIVA RESERVELOMO LOADING AND OFF LOADING NG ALONG THE ROAD.AND TURN BACK TO P702 PROCEED TO HIVA RESERVE LOADING AND OFF LOADING ALONG THE ROAD THE ROAD AND PASS MTHUNZIWOXOLO SCHOOL PROCEED
12.8	KZPRERC2797422 - ULUNDI TO NTANDAKUWELA (LOCAL). FROM ULUNDI PLAZA TAXI RANK TURN RIGHT TO JOIN PRINCESS MAG RIGHT TO JOIN P702 AND PROCEED TO NTANDAKUWELA RESERVE LO RESERVE LOADING AND OFF LOADING ALONG THE ROAD, PROCEED T ALONG THE ROAD AND TURN BACK TO ULUNDI –PLAZA TAXI RANK US	ADING AND C	OFF LOADING ALONG THE ROAD, PROCEED TO MANEKWANE NE RESERVE LOADING AND OFF LOADING AND OFF LOADING
12.9	KZPRERC2797471 - ULUNDI TO WELA (LOCAL) FROM ULUNDI-PLAZA TAXI RANK TURN RIGHT TO JOIN PRINCESS MAG WITH P702 AND TURN RIGHT TO WELA RESERVE LOADING AND OFF LO WITH SAME ROUTE TO ULUNDI-PLAZA TAXI RANK.		
12.10	KZPRERC2797520 - ULUNDI TO ZONDELA (LOCAL) FROM ULUNDI – PLAZA TAXI RANK TURN LEFT TO JOIN PRINCESS MAG JOIN KING MPANDE STREET, PASS KING MAGEBA PUBLIC SCHOOL AN		
12.11	KZPRERC2797569 - ULUNDI TO THOKOZA (LOCAL) FROM ULUNDI – PLAZA TAXI RANK TURN RIGHT TO JOIN PRINCESS MA KING CETSHWAYO HIGHWAYP700 TURN RIGHT TOWARDS THENGISAN LOADING ALONG THE ROAD PROCEED TO THOKOZA RESERVE AND RI	NGAYE PRIMA	RY SCHOOL AND PASS THOKOZA STORE LOADING AND OFF
12.12	KZPRERC2797618 - ULUNDI TO EZIHLABENI (LOCAL) FROM ULUNDI-PLAZA TAXI RANK TURN RIGHT TO JOIN PRINCESS MAG JOIN KING CETSHWAYO)P700 PASS ONDINI MUSEUM TURN LEFT TO NI ULUNDI PLAZA TAXI RANK WITH SAME ROUTE.		
12.13	KZPRERC2797667 - ULUNDI TO NHLUNGWANE (LOCAL) FROM ULUNDI - PLAZA TAXI RANK TURN RIGHT TO JOIN PRINCESS MA NQUNQE PRIMARY SCHOOL, PASS MLABA TRIBAL AUTHORITY SCHOO THE ROAD AND TURN BACK TO P700 TURN LEFT TO KWATHUTHU, PRC TURN BACK TO P700,TURN LEFT TO NTABANKULU RESERVE LOADING DINDI RESERVE WITH P700 LOADING AND OFF LOADING ALONG THE F LOADING ALONG THE ROAD AND TURN BACK TO P700 PROCEED AND LOADING AND OFF LOADING ALONG THE ROAD AND TURN BACK TO P LOADING AND OFF LOADING ALONG THE ROAD AND TURN BACK TO P BACK TO ULUNDI-PLAZA TAXI RANK USING THE SAME ROUTE.	L, TURN LEFT DCEED TO NK AND OFF LOA ROAD ,TURN R PASS NHLUNG 700 TURN RIG	TO NTILINGWE RESERVE LOADING AND OFF LOADING ALONG ONJANE LOADING AND OFF LOADING ALONG THE ROAD, AND NDING ALONG THE ROAD. TURN BACK TO P700 PROCEED TO IGHT WITH D1702 TO NJOMELWANE RESERVE LOADING AND OFF SWANE HIGH SCHOOL TURN LEFT TO ZILULWANE RESERVE HT WITH D1733 TO NQULWANE RESERVE LOADING AND OFF



LGKZNG33-2022-NOV

REGION: ALL

KZPRERC2797716 - ULUNDI TO OKHUKHO (LOCAL) FROM ULUNDI PLAZA TAXI RANK TURN RIGHT TO JOIN PRINCESS MAGOGO STREET, AND TURN LEFT TO JOIN KING DINIZULU HIGHWAY AND TURN LEFT TO KING CETSHWAYOVP700 PASS MGABABA RESERVE LOADING AND OFF LOADING ALONG THE ROAD PROCEED TO OKHUKHO MINE AND TURN 12.14 BACK TO ULUNDI PLAZA TAXI RANK USING THE SAME ROUTE KZPRERC2797765 - ULUNDI TO DUMANENI (LOCAL) 12.15 FROM ULUNDI PLAZA TAXI RANK TURN RIGHT TO JOIN PRINCESS MAGOGO STREET AND TURN LEFT TO KING CETSHWAYO\P700 AND TURN RIGHT TO DUMANENI RESERVE LOADING AND OFF LOADING ALONG THE ROAD PASS TSHENILOLWAZI SCHOOL PROCEED TO DUMANENI AND PASS KWAMAYISE STORE AND PROCEED TO EKUJULENI SCHOOL AND TURN BACK TO ULUNDI-PLAZA TAXI RANK USING THE SAME ROUTE. KZPRERC2797814 - ULUNDI TO HLOPHEKHULU (LOCAL)
FROM ULUNDI-PLAZA TAXI RANK TURN RIGHT TO PRINCESS MAGOGO STREET AND TURN LEFT TO KING DINIZULU HIGHWAY AND TURN LEFT TO
KING CETSHWAYO AND TURN LEFT WITH D1700 PROCEED TO HLOPHEKHULU TURN RIGHT TO D1715 PASS KWAGIJIMA STORE AND TURN BACK AND 12.16 TURN BACK AT HLOPHEKHULU RESERVE AND TURN BACK TO ULUNDI-PLAZA TAXI RANK USING THE SAME ROUTE KZPRERC2797863 - ULUNDI TO KWACEZA (LOCAL)
FROM ULUNDI PLAZA TAXI RANK ASSOCIATION TURN RIGHT TO JOIN PRINCESS MAGOGO STREET AND TURN RIGHT TO JOIN KING DINUZULU
HIGHWAY PROCEED TO JOIN P522,PROCEED TO MADAKA RESERVE LOADING AND OFF LOADING ALONG THE ROAD, PROCEED TO NDINDE RESERVE
LOADING AND OFF LOADING ALONG THE ROAD, PROCEED TO MAME RESERVE, LOADING AND OFF LOADING ALONG THE ROAD PROCEED WITH 12.17 LOADING AND OFF LOADING ALONG THE ROAD, PROCEED TO MAME RESERVE, LOADING AND OFF LOADING ALONG THE ROAD PROCEED WITH P52/R66 AND TURN LEFT WITH P487 TO KWACEZA PROCEED TO PHANGODE RESERVE LOADING AND OFF LOADIND ALONG THE ROAD, PROCEED TO EZIMFABENI RESERVE LOADING AND OFF LOADING ALONG THE ROAD, PROCEED TO DIABANE RESERVE LOADING AND OFF LOADING ALONG THE ROAD, PROCEED TO DAMBA RESERVE LOADING AND OFF LOADING ALONG THE ROAD, PROCEED TO NHLONGA RESERVE LOADING AND OFF LOADING ALONG THE ROAD, TURN WITH D1722 TO THULASIZWE RESERVE LOADING AND OFF LOADING ALONG THE ROAD, TURN WITH D1722 TO THULASIZWE RESERVE LOADING AND OFF LOADING ALONG THE ROAD, PROCEED TO KWADUVELA RESERVE, AND TURN LEFT TO THULASIZWE HOSPITAL AND TURN BACK TO CEZA HOSPITAL, PROCEED TO MPHONGOZINI SCHOOL LOADING AND OFF LOADING ALONG THE ROAD AND BACK TO ULUNDI PLAZA TAXI RANK USING THE SAME ROUTE. KZPRERC2797912 - ULUNDI TO ISITETEMU IDLEBE (LOCAL)
FROM ULUNDI-TAXI RANK AND TURN RIGHT TO JOIN PRINCESS MAGOGO STREET AND TURN RIGHT TO JOIN KING DINIZULU HIGHWAY AND TURN
LEFT TO JOIN P244 AND PROCEED PASS NKONJENI AREA, AND PROCEED TO MHLAHLANE RESERVE AND TURN RIGHT TO JOIN P704 PROCEED TO
KWAMAHLEZA RESERVE AND TURN RIGHT TO JOIN 2292,PROCEED TO GOQO RESERVE, PROCEED TO KWANGENETSHENI RESERVE AND TURN BACK
TO JOIN P704,PROCEED AND PASS IDLEBE STORE AND TURN RIGHT TO D1718, PASS IDLEBE SCHOOL AND TURN RIGHT WITH 2293 PROCEED TO
OGODWENI RESERVE PROCEED TO D1718 AND TURN RIGHT WITH P704 PASS MWELASE PRIMARY SCHOOL PROCEED TO MLOVU RESERVE AND
TURN BACK WITH P704 AND TURN RIGHT WITH D1719 TO ISITETEMU RESERVE LOADING AND OFF LOADING ALONG THE ROAD AND TURN BACK TO 12.18 ULUNDI -PLAZA TAXI RANK USING THE SAME ROUTE. KZPRERC2797961 - ULUNDI TO OSUTHU (LOCAL) 12.19 KZPHERCZ/97961 - JUDIO TO COUTHO (LOCAL)
FROM ULUNDI PLAZA TAXI RANK TURN RIGHT TO JOIN PRINCESS MAGOGO STREET AND TURN RIGHT TO JOIN KING DINIZULU HIGHWAY PROCEED
TO PS22 PASS NDINDE RESERVE PROCEED PASS KWAMAME TURN LEFT WITH D1820 TO OSUTU RESERVE LOADING AND OFF LOADING ALONG THE
ROAD PROCEED PASS SONKESHANA PRIMARY SCHOOL LOADING AND OFF LOADING ALONG THE ROAD ,PROCEED AND PASS OSUTHU SCHOOL
LOADING AND OFF LOADING ALONG THE ROAD PROCEED AND PASS QUEEN KAMSWELI SCHOOL LOADING AND OFF LOADING ALONG THE ROAD AND PROCEED TO OSUTHU TAXI RANK LOADING AND OFF LOADING ALONG THE ROAD AND TURN BACK TO ULUNDI PLAZA TAXI RANK USING THE KZPRERC2798010 - ULUNDI TO ESIGODIPHOLA (LOCAL) FROM ULUNDI PLAZA TAXI RANK AND TURN RIGHT TO JOIN PRINCESS MAGOGO STREET AND TURN LEFT TO JOIN KING DINIZULU HIGHWAY AND TURN RIGHT TO JOIN R34 LOADING AND OFF LOADING ALONG THE ROAD PROCEED AND PASS MAKHOSINI RESERVE AND TURN RIGHT TO LANDULWAZI PRIMARY SCHOOL AND PROCEED TO ESIGODIPHOLA RESERVE LOADING AND OFF LOADING ALONG THE ROAD, PROCEED AND PASS 12.20 ANDULWAZI PRIMARY SCHOOL LOADING AND OFF LOADING ALONG THE ROAD AND TURN BACK TO ULUNDI PLAZA TAXI RANK USING THE SAME KZPRERC2798059 - ULUNDI TO DENNY DALTON (LOCAL)
FROM ULUNDI PLAZA TAXI RANK AND TURN RIGHT TO JOIN PRINCESS MAGOGO STREET AND TURN LEFT TO JOIN KING DINIZULU HIGHWAY
PROCEED TO ULUNDI 19 WITH P52 AND TURN RIGHT TO JOIN R34, PROCEED TO EMAKHOSINI RESERVE LOADING AND OFF LOADING ALONG THE
PROCEED AND CROSS MAPHOMA BRIDGE PASS MPOFAZANA CRÈCHE PROCEED TO P47 AND TURN RIGHT TO DENNY DALTON PASS MDUMEZWENI
STORE LOADING AND OFF LOADING ALONG THE ROAD PROCEED AND TURN RIGHT WITH PASS BUHLEBELANGA SCHOOL LOADING AND OFF
LOADING ALONG THE ROAD AND TURN LEFT PASS MPUNGAMHLOPHE POLICE STATION LOADING AND OFF LOADING ALONG THE ROAD PASS
PENTECOSTAL CHURCH LOADING AND OFF LOADING ALONG THE ROAD PROCEED WITH D 3142 LOADING AND OFF LOADING ALONG THE ROAD AND
TURN LEFT WITH D 3144 DROCEED TO ETIPOLAMY LESCENCE AND THEN BACK TO UT HIDDLE LACA TAXI RANK UISING THE SAME ROUTE 12.21 TURN LEFT WITH D 3144 PROCEED TO EZIBOMVU RESERVE AND TURN BACK TO ULUNDI-PLAZA TAXI RANK USING THE SAME ROUTE KZPRERC2798108 - ULUNDI TO BABANANGO (LOCAL DISTANCE)
FROM ULUNDI – PLAZA TAXI RANK AND TURN RIGHT TO JOIN PRINCESS MAGOGO STREET AND TURN LEFT TO JOIN KING DINIZULU HIGHWAY, AND PROCEED TO ULUNDI 19 WITH R 66 TO JOIN R34 PASS EMAKHOSINI RESERVE AND TURN LEFT TO BABANANGO RESERVE WITH P432 LOADING AND OFF LOADING ALONG THE ROAD PROCEED WITH P432 TO BABANANGO PASS KONINGSDAL FARM PROCEED AND CROSS MPEMBENI BRIDGE 12.22 PROCEED TO P250, LOADING AND OFF LOADING ALONG THE ROAD TURN RIGHT TO JOIN P48 PROCEED TO BABANANGO LOADING AND OFF LOADING ALONG THE ROAD, PASS BABANANGO VILLAGE PROCEED TO BABANANGO VILLAGE PROCEED TO BABANANGO TAXI RANK AND TURN BACK TO ULUNDI –PLAZA TAXI RANK USING THE SAME ROUTE SAME HOUTE.

KZPRERC2798157 - ULUNDI VIA KWACEZA TO VRYHEID (LONG DISTANCE)
FROM ULUNDI-PLAZA TAXI RANK TURN RIGHT TO JOIN PRINCESS MAGOGO STREET AND TURN RIGHT TO JOIN KING DINIZULU HIGHWAY PROCEED
TO JOIN P522, PROCEED TO MADAKA RESERVE LOADING AND OFF LOADING ALONG THE ROAD, PROCEED TO NDINDE RESERVE LOADING AND OFF
LOADING ALONG THE ROAD, PROCEED TO MAME RESERVE, LOADING AND OFF LOADING ALONG THE ROAD PROCEED WITH P522/A66 AND TURN
LEFT TO KWA-CEZA PROCEED TO PHANGODE RESERVE LOADING AND OFF LOADING ALONG THE ROAD, PROCEED TO EZIMFABENI RESERVE,
LOADING AND OFF LOADING ALONG THE ROAD, PROCEED TO DLABANE RESERVE LOADING AND OFF LOADING ALONG THE ROAD, PROCEED TO
DAMBA RESERVE LOADING AND OFF LOADING ALONG THE ROAD, PROCEED TO NHLONGA RESERVE LOADING AND OFF LOADING ALONG THE ROAD,
PROCEED TO KWA-BRUSH RESERVE LOADING AND OFF LOADING AND TURN BACK TO KWADUVELA RESERVE PROCEED TO P487 TURN RIGHT TO JOIN R34 ,TURN RIGHT AND PROCEED TO VRYHEID TAXI RANK OFF LOADING AND TURN BACK TO KWADUVELA USING THE SAME ROUTE. 12.23 KZPRERC2798255 - ULUNDI TO DUMANENI (LOCAL) 12.24 FROM ULUNDI PLAZA TAX RANK TURN RIGHT TO JOIN PRINCESS MAGOGO STREET AND TURN LEFT TO JOIN KING DINUZULU AND TURN LEFT TO JOIN KING CETSHWAYO P700 PASS ONDINI MUSEUM PROCEED TO DUMANENI RESERVE LOADING AND OFFLOADING AND BACK THROUGH THE SAME ROUTE. KZPRERC2798304 - ULUNDI TO DUNDEE (LONG DISTANCE)
FROM ULUNDI TAXI RANK TURN RIGHT TO JOIN PRINCESS MAGOGO AND TURN LEFT TO JOIN KING DINIZULU HIGHWAY JOIN R66, PROCEED TO
ULUNDI19 AND TURN RIGHT TO JOIN R34 PROCEED AND TURN LEFT TO JOIN R33, TURN LEFT AND PROCEED WITH R33 TO DUNDEE AND TURN RIGHT
TAXI RANK. OFFLOAD AND LOAD PASSENGERS BACK TO ULUNDI USING THE SAME ROUTE. 12.25 KZPRERC2798353 - ULUNDI TO NEWCASTLE (LONG DISTANCE) 12.26 NZFHEROZ/39535-3 TUDIO TO NEWGOSTIE (LONG DISTANCE)
FROM ILUNDI PLAZA TAXI RANK TURN RIGHT TO JOIN PRINCESS MAGOGO TURN LEFT TO JOIN KING DINUZULU HIGHWAY JOIN R66 TURN RIGHT TO
JOIN R34 PROCEED AND TURN LEFT TO JOIN R 33 AND TURN LEFT PROCEED AND TURN RIGHT AT BLOOD RIVER INTERSECTION, PROCEED TURN
LEFT TO JOIN 2483 TURN LEFT TO JOIN N11 TURN RIGHT TO JOIN ALLEN STREET JOIN MURCHISON STREET AND TURN TO JURN TO JOIN ALLEN STREET AND TURN TO JURN TO JOIN ALLEN STREET JOIN WIRCHISON STREET AND TURN TO SAME ROUTE.



LGKZNG33-2022-NOV

REGION: ALL

12.27 KZPRERC2798402 - ULUNDI TO LADYSMITH (LONG DISTANCE)
FROM ULUNDI TAXI RANK TURN RIGHT TO JOIN PRINCESS MAGOGO STREET, TURN LEFT TO JOIN KING DINUZULU HIGHWAY, PROCEED TO ULUNDI
19 TURN RIGHT TO JOIN R34, PROCEED TO R33, PROCEED TO DUNDEE PROCEED TO R602, PROCEED TO N11 BECOMING NEWCASTLE ROAD,
PROCEED TO LADYSMITH TAXI RANK ON QUEEN STREET OFF LOADING AND LOADING AND BACK TO ULUNDI USING THE SAME ROUTE.

12.28 KZPRERC2797324 - ULUNDI TO NHLAZATSHE (LOCAL)
FROM ULUNDI PLAZA TAXI RANK TURN RIGHT TO JOIN PRINCESS MAGOGO STREET AND TURN RIGHT TO JOIN KING DINIZULU STREET AND TURN
LEFT WITH P244 PROCEED TO MILAHLANE RESERVE LOADING AND OFF LOADING ALONG THE ROAD, PASS THWASANE HIGH SCHOOL PROCEED TO
NHLAZATSHE RESERVE LOADING AND OFF LOADING ALONG THE ROAD AND TURN BACK TO ULUNDI PLAZA TAXI RANK USING THE SAME ROUTES.

12.29 KZPRERC2798206 - ULUNDI VIA KWADUVELA TO JOHANNESBURG (LONG DISTANCE)
FROM ULUNDI TAXI RANK TURN RIGHT TO JOHANNESBURG (LONG DISTANCE)
FROM ULUNDI TAXI RANK TURN RIGHT TO JOHN PRINCESS MAGOGO STREET AND TURN RIGHT TO JOHN KING DINIZULU HIGHWAY AND TURN LEFT TO
JOHN PS22 PROCEED TO MADAKA RESERVE, PROCEED TO MAME RESERVE, PROCEED WITH PS22N66 AND TURN LEFT TO P487 TO KWACEZA
PROCEED TO PHANGODE RESERVE, PROCEED TO EZIMFABENI RESERVE, PROCEED WITH PS22N66 AND TURN LEFT TO DAMBA RESERVE
PROCEED TO NHLONGA RESERVE, PROCEED TO KWABRUSH RESERVE, TURN WITH D1722 TO RESERVE, PROCEED TO KWADUVELA RESERVE
PROCEED TO THULASIZWEVCEZA HOSPITAL, PROCEED TO MHONGOZINI SCHOOL PROCEED TO KWADUVELA LOADING PROCEED TO P487, TURN
RIGHT TO JOHN R34, AND TURN RIGHT TOWARDS VRYHEID, AND TURN LEFT TO JOHN R33 TURN RIGHT PROCEED TO JOHN 11 PROCEED TO
VOLKRUST PROCEED TO R23, PROCEED TO N3, PROCEED TO M2 PROCEED TO JOHN RISSIK STREET PROCEED TO PARK CITY RANK, LOADING AND
OFF LOADING ALONG THE ROAD AND TURN BACK TO ULUNDI USING THE SAME ROUTE.



LGKZNG33-2022-NOV

1)	Application Number: APP0142978	2)	Gazette Number: LGKZNG33-2022-NOV
3)	Applicant: MW BUTHELEZI ID NO. 5702235299084 Association: MAHLABATHINI-ULUNDI TRANS. ASSOCIATION	4)	Applicant Address: P.O BOX 586 ULUNDI 3838
5)	Existing Licence Holder: NOT APPLICABLE ID NO. NOT APPLICABLE	6)	Existing Licence Holder Address: NOT APPLICABLE
7)	Type of application: ADD AUTHORISATIONS/ROUTES	8)	Operating Licence Number: LGKZN0803000499
9)	Vehicle Type: MINIBUS	10)	1 X 13 (SEATED) + 0 (STANDING)
11)	Region: ZULULAND		
12.1	KZPRERC2797030 - ULUNDI TO MABEDLANA (LOCAL) FROM ULUNDI PLAZA TAXI RANK TURN RIGHT TO JOIN PRINCESS MAGOGG GUMEDE STREET WHICH BECOMES UMKHULUTSHANE STREET AND TURN LOADING AND OFFLOADING ALONG THE ROAD, TURN RIGHT ON THE RESE OFFLOADING ALONG THE ROAD AND TURN BACK TO ULUNDI PLAZA TAXI R	TO JOIN RVOIR T	P734 ROAD TO NDLOVANE HIGH SCHOOL ROAD.GO STRAIGHT, ANKS TOWARDS MHLAHLANE RESERVE LOADING AND
12.2	KZPRERC2797079 - ULUNDI TO MKHAZANA (LOCAL) FROM ULUNDI PLAZA TAXI RANK TURN RIGHT TO JOIN PRINCESS MAGOGC LOADING ALONG THE ROAD STRAIGHT AND PASS MAQHINGA HIGH SCHOO BACK TOWARDS WHITE UMFOLOZI BRIDGE TOWARDS KWAMJIBHA RESER' ROUTE.	L TURN	RIGHT TOWARDS GODLUMKHONTO PRIMARY SCHOOL AND TURN
12.3	KZPRERC2797128 - ULUNDI TO UNIT A (LOCAL) FROM ULUNDI PLAZA TAXI RANK TURN RIGHT TO JOIN PRINCESS MAGOGO MNYAMANA ROAD TURN LEFT TO JOIN MFOLOZI STREET AND TURN BACK		
12.4	KZPRERC2797177 - ULUNDI TO UNIT C & D (LOCAL) FROM ULUNDI PLAZA TAXI RANK TURN RIGHT TO JOIN PRINCESS MAGOGO PASS UNIT C LOADING AND OFF LOADING ALONG THE ROAD PASS, PRINCE SECTION D AND TURN LEFT TO JOIN DR. DENNIS MADIDE STREET PROCEE THE ROAD TURN RIGHT TO JON F.T MDLALOSE STREET LOADING AND OFF USING THE SAME ROUTE.	DABULA DING TO	AMANZI SCHOOL TURN RIGHT TO JOIN KING SHAKA STREET TO EMTHONJANENI STREET LOADING AND OFF LOADING ALONG
12.5	KZPRERC2797226 - ULUNDI TO MASHONA (LOCAL) FROM ULUNDI PLAZA TAXI RANK TURN RIGHT TO JOIN PRINCESS MAGOGC LOADING ALONG THE ROAD, PASS MAHLABATHINI PRIMARY SCHOOL TURN PROCEED TO ST. FRANCIS HOSPITAL AND TURN BACK TO ULUNDI PLAZA T	RIGHT	TO JOIN P702 LOADING AND OFF LOADING ALONG THE ROAD
12.6	KZPRERC2797275 - ULUNDI TO NKONJENI (LOCAL) FROM ULUNDI PLAZA TAXI RANK TURN RIGHT TO JOIN PRINCESS MAGOGO JOIN P244/MAYIWANE-MASHONA JUNCTION TURN RIGHT WITH D1721 TO NI PROCEED TO KWAPHINDANGENE RESERVE LOADING AND OFF LOADING A LOADING ALONG THE ROAD, PROCEED WITH D1717 TO VEZUNYAWO AND RANK USING THE SAME ROUTE.	KONJENI LONG TH	HOSPITAL LOADING AND OFF LOADING ALONG THE ROAD HE ROAD, PROCEED TO KWANGILAZI STORE LOADING AND OFF
12.7	KZPRERC2797324 - ULUNDI TO NHLAZATSHE (LOCAL) FROM ULUNDI PLAZA TAXI RANK TURN RIGHT TO JOIN PRINCESS MAGOGG LEFT WITH P244 PROCEED TO MHLAHLANE RESERVE LOADING AND OFF LO NHLAZATSHE RESERVE LOADING AND OFF LOADING ALONG THE ROAD AN	DADING A	ALONG THE ROAD, PASS THWASANE HIGH SCHOOL PROCEED TO
12.8	KZPRERC2797373 - ULUNDI TO XOLO \ LOMO (LOCAL) FROM ULUNDI PLAZA TAXI RANK TURN RIGHT TO JOIN PRINCESS MAGOGO RIGHT TO JOIN P702 PROCEED AND PASS MASHONA, PASS ST FRANSIS, P/ ROAD AND PROCEED TO XOLO LOADING AND OFF LOADING ALONG THE R ALONG THE ROAD AND TURN LEFT TO XASANA RESERVE LOADING AND OF LOMO RESERVE LOADING AND OFF LOADING ALONG THE ROAD ,PROCEEL PROCEED WITH P702 AND PASS LOMO CLINIC LOADING AND OFF LOADING WITHP702 LOADING AND OFF LOADING ALONG THE ROAD AND TURN BACK	ASS KWA OAD PR FF LOADI TO ISIP ALONG	NUTHELA RESERVE, LOADING AND OFF LOADING ALONG THE OCEED TO ISPHIVA RESERVELOMO LOADING AND OFF LOADING NG ALONG THE ROAD.AND TURN BACK TO P702 PROCEED TO HIVA RESERVE LOADING AND OFF LOADING ALONG THE ROAD THE ROAD AND PASS MTHUNZIWOXOLO SCHOOL PROCEED
12.9	KZPRERC2797422 - ULUNDI TO NTANDAKUWELA (LOCAL). FROM ULUNDI PLAZA TAXI RANK TURN RIGHT TO JOIN PRINCESS MAGOGC RIGHT TO JOIN P702 AND PROCEED TO NTANDAKUWELA RESERVE LOADIN RESERVE LOADING AND OFF LOADING ALONG THE ROAD, PROCEED TO SA ALONG THE ROAD AND TURN BACK TO ULUNDI –PLAZA TAXI RANK USING T	ig and c angoyai	OFF LOADING ALONG THE ROAD, PROCEED TO MANEKWANE NE RESERVE LOADING AND OFF LOADING AND OFF LOADING
12.10	KZPRERC2797471 - ULUNDI TO WELA (LOCAL) FROM ULUNDI-PLAZA TAXI RANK TURN RIGHT TO JOIN PRINCESS MAGOOG WITH P702 AND TURN RIGHT TO WELA RESERVE LOADING AND OFF LOADII WITH SAME ROUTE TO ULUNDI-PLAZA TAXI RANK.		
12.11	KZPRERC2797520 - ULUNDI TO ZONDELA (LOCAL) FROM ULUNDI – PLAZA TAXI RANK TURN LEFT TO JOIN PRINCESS MAGOGO JOIN KING MPANDE STREET, PASS KING MAGEBA PUBLIC SCHOOL AND BA		
12.12	KZPRERC2797569 - ULUNDI TO THOKOZA (LOCAL) FROM ULUNDI – PLAZA TAXI RANK TURN RIGHT TO JOIN PRINCESS MAGOG KING CETSHWAYO HIGHWAYNP700 TURN RIGHT TOWARDS THENGISANGAY LOADING ALONG THE ROAD PROCEED TO THOKOZA RESERVE AND RETUR	E PRIMA	RY SCHOOL AND PASS THOKOZA STORE LOADING AND OFF
12.13	KZPRERC2797618 - ULUNDI TO EZIHLABENI (LOCAL) FROM ULUNDI-PLAZA TAXI RANK TURN RIGHT TO JOIN PRINCESS MAGOGO JOIN KING CETSHWAYOP700 PASS ONDINI MUSEUM TURN LEFT TO NDAYII ULUNDI PLAZA TAXI RANK WITH SAME ROUTE.		



LGKZNG33-2022-NOV

REGION: ALL

KZPRERC2797667 - ULUNDI TO NHLUNGWANE (LOCAL)
FROM ULUNDI - PLAZA TAXI RANK TURN RIGHT TO JOIN PRINCESS MAGOGO AND TURN LEFT TO JOIN KING CETSHWAYO HIGHWAY \P700 PASS
NQUNQE PRIMARY SCHOOL, PASS MLABA TRIBAL AUTHORITY SCHOOL, TURN LEFT TO NTILINGWE RESERVE LOADING AND OFF LOADING ALONG
THE ROAD AND TURN BACK TO P700 TURN LEFT TO KWATHUTHU, PROCEED TO NKONJANE LOADING AND OFF LOADING ALONG THE ROAD, AND
TURN BACK TO P700, TURN LEFT TO NTABANKULU RESERVE LOADING AND OFF LOADING ALONG THE ROAD. TURN BACK TO P700 PROCEED TO
DINDI RESERVE WITH P700 LOADING AND OFF LOADING ALONG THE ROAD, TURN RIGHT WITH D1702 TO NJOMELWANE RESERVE LOADING AND OFF
LOADING ALONG THE ROAD AND TURN BACK TO P700 PROCEED AND PASS NHLUNGWANE HIGH SCHOOL TURN LEFT TO ZILULWANE RESERVE
LOADING ALONG THE ROAD AND BACK TO P700 PROCEED AND TURN RIGHT WITH D1733 TO NOULWANE RESERVE LOADING AND OFF
LOADING ALONG THE ROAD AND BACK TO P700 PROCEED AND TURN LEFT WITH HLUSHWANA PRIMARY SCHOOL TO BHEKIMBAZO RESERVE AND
BACK TO ULUNDI-PLAZA TAXI RANK USING THE SAME ROUTE. 12.14

BACK TO ULUNDI-PLAZA TAXI RANK USING THE SAME ROUTE

12.15 KZPRERC2797716 - ULUNDI TO OKHUKHO (LOCAL)

FROM ULUNDI PLAZA TAXI RANK TURN RIGHT TO JOIN PRINCESS MAGOGO STREET, AND TURN LEFT TO JOIN KING DINIZULU HIGHWAY AND TURN LEFT TO KING CETSHWAYO\P700 PASS MGABABA RESERVE LOADING AND OFF LOADING ALONG THE ROAD PROCEED TO OKHUKHO MINE AND TURN BACK TO ULUNDI PLAZA TAXI RANK USING THE SAME ROUTE.

12.16

KZPRERC2797765 - ULUNDI TO DUMANENI (LOCAL) FROM ULUNDI PLAZA TAXI RANK TURN RIGHT TO JOIN PRINCESS MAGOGO STREET AND TURN LEFT TO KING CETSHWAYO\P700 AND TURN RIGHT TO DUMANENI RESERVE LOADING AND OFF LOADING ALONG THE ROAD PASS TSHENILOLWAZI SCHOOL PROCEED TO DUMANENI AND PASS KWAMAYISE STORE AND PROCEED TO EKUJULENI SCHOOL AND TURN BACK TO ULUNDI-PLAZA TAXI RANK USING THE SAME ROUTE

KZPRERC2797814 - ULUNDI TO HLOPHEKHULU (LOCAL) 12.17

FROM ULUNDI-PLAZA TAXI RANK TURN RIGHT TO PRINCESS MAGOGO STREET AND TURN LEFT TO KING DINIZULU HIGHWAY AND TURN LEFT TO KING CETSHWAYO AND TURN LEFT WITH D1700 PROCEED TO HLOPHEKHULU TURN RIGHT TO D1715 PASS KWAGIJIMA STORE AND TURN BACK AND TURN BACK AND TURN BACK AT HLOPHEKHULU RESERVE AND TURN BACK TO ULUNDI-PLAZA TAXI RANK USING THE SAME ROUTE.

12.18

KZPRERC2797863 - ULUNDI TO KWACEZA (LOCAL)
FROM ULUNDI PLAZA TAXI RANK ASSOCIATION TURN RIGHT TO JOIN PRINCESS MAGOGO STREET AND TURN RIGHT TO JOIN KING DINUZULU
HIGHWAY PROCEED TO JOIN P522,PROCEED TO MADAKA RESERVE LOADING AND OFF LOADING ALONG THE ROAD, PROCEED TO NDINDE RESERVE
LOADING AND OFF LOADING ALONG THE ROAD, PROCEED TO MAME RESERVE, LOADING AND OFF LOADING ALONG THE ROAD PROCEED WITH
P52/R66 AND TURN LEFT WITH P487 TO KWACEZA PROCEED TO PHANGODE RESERVE LOADING AND OFF LOADIND ALONG THE ROAD, PROCEED
TO EZIMFABENI RESERVE LOADING AND OFF LOADING ALONG THE ROAD, PROCEED ROAD, PROCEED TO DAMBA RESERVE LOADING AND OFF LOADING ALONG THE ROAD, PROCEED TO MILONGA RESERVE LOADING AND OFF LOADING AND HOSPITAL AND TURN BACK TO CEZA HOSPITAL, PROCEED TO MPHONGOZINI SCHOOL LOADING AND OFF LOADING ALONG THE ROAD AND BACK TO ULUNDI PLAZA TAXI RANK USING THE SAME ROUTE.

12.19

KZPRERC2797912 - ULUNDI TO ISITETEMUN IDLEBE (LOCAL)
FROM ULUNDI-TAXI RANK AND TURN RIGHT TO JOIN PRINCESS MAGOGO STREET AND TURN RIGHT TO JOIN KING DINIZULU HIGHWAY AND TURN
LEFT TO JOIN P244 AND PROCEED PASS NKONJENI AREA, AND PROCEED TO MHLAHLANE RESERVE AND TURN RIGHT TO JOIN P704 PROCEED TO
KWAMAHLEZA RESERVE AND TURN RIGHT TO JOIN 2292, PROCEED TO GOQO RESERVE, PROCEED TO KWANGENETSHENI RESERVE AND TURN BACK
TO JOIN P704, PROCEED AND PASS IDLEBE STORE AND TURN RIGHT TO D1718, PASS IDLEBE SCHOOL AND TURN RIGHT WITH 2293 PROCEED TO
OGODWENI RESERVE PROCEED TO D1718 AND TURN RIGHT WITH P704 PASS MWELASE PRIMARY SCHOOL PROCEED TO MLOVU RESERVE AND
TURN BACK WITH P704 AND TURN RIGHT WITH D1719 TO ISITETEMU RESERVE LOADING AND OFF LOADING ALONG THE ROAD AND TURN BACK TO
ULUNDI -PLAZA TAXI RANK USING THE SAME ROUTE.

12.20 KZPRERC2797961 - ULUNDI TO OSUTHU (LOCAL)

TO FROM ULUNDI PLAZA TAXI RANK TURN RIGHT TO JOIN PRINCESS MAGOGO STREET AND TURN RIGHT TO JOIN KING DINIZULU HIGHWAY PROCEED TO P522 PASS NDINDE RESERVE PROCEED PASS KWAMAME TURN LEFT WITH D1820 TO OSUTU RESERVE LOADING AND OFF LOADING ALONG THE ROAD PROCEED PASS SONKESHANA PRIMARY SCHOOL LOADING AND OFF LOADING ALONG THE ROAD ,PROCEED AND PASS OSUTHU SCHOOL LOADING AND OFF LOADING ALONG THE ROAD PROCEED AND PASS QUEEN KAMSWELI SCHOOL LOADING AND OFF LOADING ALONG THE ROAD AND PROCEED TO OSUTHU TAXI RANK LOADING AND OFF LOADING ALONG THE ROAD AND TURN BACK TO ULUNDI PLAZA TAXI RANK USING THE SAME ROUTE

12.21

KZPRERC2798010 - ULUNDI TO ESIGODIPHOLA (LOCAL)
FROM ULUNDI PLAZA TAXI RANK AND TURN RIGHT TO JOIN PRINCESS MAGOGO STREET AND TURN LEFT TO JOIN KING DINIZULU HIGHWAY AND
TURN RIGHT TO JOIN R34 LOADING AND OFF LOADING ALONG THE ROAD PROCEED AND PASS MAKHOSINI RESERVE AND TURN RIGHT TO
LANDULWAZI PRIMARY SCHOOL AND PROCEED TO ESIGODIPHOLA RESERVE LOADING AND OFF LOADING ALONG THE ROAD, PROCEED AND PASS
LANDULWAZI PRIMARY SCHOOL LOADING AND OFF LOADING ALONG THE ROAD AND TURN BACK TO ULUNDI PLAZA TAXI RANK USING THE SAME ROUTE DETAILED

KZPRERC2798059 - ULUNDI TO DENNY DALTON (LOCAL) FROM ULUNDI PLAZA TAXI RANK AND TURN RIGHT TO JOIN PRINCESS MAGOGO STREET AND TURN LEFT TO JOIN KING DINIZULU HIGHWAY PROCEED TO ULUNDI 19 WITH P52 AND TURN HIGHT TO JOIN PHINCESS MAGGIGS STREET AND TURN LEFT TO JOIN KING DINIZULU HIGHWAY
PROCEED TO ULUNDI 19 WITH P52 AND TURN RIGHT TO JOIN R34, PROCEED TO EMAKHOSINI RESERVE LOADING AND OFF LOADING ALLONG THE
PROCEED AND CROSS MAPHOMA BRIDGE PASS MPOFAZANA CRÈCHE PROCEED TO P47 AND TURN RIGHT TO DENNY DALTON PASS MDUMEZWENI
STORE LOADING AND OFF LOADING ALONG THE ROAD PROCEED AND TURN RIGHT WITH PASS BUHLEBELANGA SCHOOL LOADING AND OFF
LOADING ALONG THE ROAD AND TURN LEFT PASS MPUNGAMHLOPHE POLICE STATION LOADING AND OFF LOADING ALONG THE ROAD PASS
PENTECOSTAL CHURCH LOADING AND OFF LOADING ALONG THE ROAD PROCEED WITH D 3142 LOADING AND OFF LOADING ALONG THE ROAD AND TURN LEFT WITH D 3144 PROCEED TO EZIBOMVU RESERVE AND TURN BACK TO ULUNDI-PLAZA TAXI RANK USING THE SAME ROUTE

12.23

KZPRERC2798108 - ULUNDI TO BABANANGO (LOCAL DISTANCE)
FROM ULUNDI – PLAZA TAXI RANK AND TURN RIGHT TO JOIN PRINCESS MAGOGO STREET AND TURN LEFT TO JOIN KING DINIZULU HIGHWAY, AND
PROCEED TO ULUNDI 19 WITH R 66 TO JOIN R34 PASS EMAKHOSINI RESERVE AND TURN LEFT TO BABANANGO RESERVE WITH P432 LOADING AND
OFF LOADING ALONG THE ROAD PROCEED WITH P432 TO BABANAGO PASS KONINGSDAL FARM PROCEED AND CROSS MPEMBENI BRIDGE
PROCEED TO P250,LOADING AND OFF LOADING ALONG THE ROAD TURN RIGHT TO JOIN P48 PROCEED TO BABANANGO LOADING AND OFF LOADING ALONG THE ROAD, PASS BABANANGO VILLAGE PROCEED TO BABANANGO TAXI RANK AND TURN BACK TO ULUNDI -PLAZA TAXI RANK USING THE

KZPRERC2798157 - ULUNDI VIA KWACEZA TO VRYHEID (LONG DISTANCE) 12.24

FROM ULUNDI-PLAZA TAXI RANK TURN RIGHT TO JOIN PRINCESS MAGOGO STREET AND TURN RIGHT TO JOIN KING DINIZULU HIGHWAY PROCEED TO JOIN P522, PROCEED TO MADAKA RESERVE LOADING AND OFF LOADING ALONG THE ROAD, PROCEED TO NDINDE RESERVE LOADING AND OFF LOADING ALONG THE ROAD, PROCEED TO MAME RESERVE, LOADING AND OFF LOADING ALONG THE ROAD PROCEED WITH P522\ R66 AND TURN LOADING ALONG THE HOAD, PROCEED TO MAME RESERVE, LOADING AND OFF LOADING ALONG THE HOAD PROCEED WITH P522/1466 AND TURN LEFT TO KWA-CEZA PROCEED TO PHANGODE RESERVE, LOADING AND OFF LOADING ALONG THE ROAD, PROCEED TO EZIMFABENI RESERVE, LOADING AND OFF LOADING ALONG THE ROAD, PROCEED TO DAMBA RESERVE LOADING ALONG THE ROAD, PROCEED TO DAMBA RESERVE LOADING AND OFF LOADING ALONG THE ROAD, PROCEED TO NHLONGA RESERVE LOADING AND OFF LOADING ALONG THE ROAD, PROCEED TO KWA-BRUSH RESERVE LOADING AND OFF LOADING AND TURN BACK TO KWADUVELA USING THE SAME ROUTE.

12.25



LGKZNG33-2022-NOV

	12.26	KZPRERC2798304 - ULUNDI TO DUNDEE (LONG DISTANCE) FROM ULUNDI TAXI RANK TURN RIGHT TO JOIN PRINCESS MAGOGO AND TURN LEFT TO JOIN KING DINIZULU HIGHWAY JOIN R66, PROCEED TO ULUNDII9 AND TURN RIGHT TO JOIN R34 PROCEED AND TURN LEFT TO JOIN R33, TURN LEFT AND PROCEED WITH R33 TO DUNDEE AND TURN RIGHT TAXI RANK. OFFLOAD AND LOAD PASSENGERS BACK TO ULUNDI USING THE SAME ROUTE.	
	12.27	KZPRERC2798353 - ULUNDI TO NEWCASTLE (LONG DISTANCE) FROM ULUNDI PLAZA TAXI RANK TURN RIGHT TO JOIN PRINCESS MAGOGO TURN LEFT TO JOIN KING DINUZULU HIGHWAY JOIN R66 TURN RIGHT TO JOIN R34 PROCEED AND TURN LEFT TO JOIN R 33 AND TURN LEFT PROCEED AND TURN RIGHT AT BLOOD RIVER INTERSECTION, PROCEED TURN LEFT TO JOIN P483 TURN LEFT TO JOIN N11 TURN RIGHT TO JOIN ALLEN STREET JOIN MURCHISON STREET AND TURN TO NEWCASTLE TAXI RANK USING VOORTREKKER STREET DROP PASSENGERS, PICK UP PASSENGERS AND RETURN TO ULUNDI USING THE SAME ROUTE.	
		FROM ULUNDI TAXI RANK TURN RIGHT TO JOIN PRINCESS MAGOGO STREET, TURN LEFT TO JOIN KING DINUZULU HIGHWAY, PROCEED TO ULUNDI 19 TURN RIGHT TO JOIN R34, PROCEED TO R33, PROCEED TO DUNDEE PROCEED TO R602, PROCEED TO N11 BECOMING NEWCASTLE ROAD,	
	12.29	KZPRERC2798206 - ULUNDI VIA KWADUVELA TO JOHANNESBURG (LONG DISTANCE) FROM ULUNDI TAXI RANK TURN RIGHT TO JOIN PRINCESS MAGOGO STREET AND TURN RIGHT TO JOIN KING DINIZULU HIGHWAY AND TURN LEFT TO JOIN P522 PROCEED TO MADAKA RESERVE, PROCEED TO MAME RESERVE, PROCEED WITH P522YR66 AND TURN LEFT TO P487 TO KWACEZA PROCEED TO PHANGODE RESERVE, PROCEED TO EZIMFABENI RESERVE, PROCEED TO DLABANE RESERVE PROCEED, TO DAMBA RESERVE PROCEED TO NHLONGA RESERVE, PROCEED TO KWABRUSH RESERVE, TURN WITH D1722 TO RESERVE, PROCEED TO KWADUVELA RESERVE PROCEED TO THULASIZWEVCZA HOSPITAL, PROCEED TO MHONGOZINI SCHOOL PROCEED TO WADUVELA LOADING PROCEED TO P487, TURN RIGHT TO JOIN R34, AND TURN RIGHT TOWARDS VRYHEID, AND TURN LEFT TO JOIN R33 TURN RIGHT PROCEED TO JOIN N11 PROCEED TO VOLKRUST PROCEED TO R23, PROCEED TO N3, PROCEED TO M2 PROCEED TO JOIN RISSIK STREET PROCEED TO PARK CITY RANK, LOADING AND LOFE LOADING ALONG THE ROAD AND TURN BACK TO ILLUNDI UISING THE SAME ROUTE.	



LGKZNG33-2022-NOV

٠,	Applicant: MW ZUNGU ID NO. 7410045482084 Association: MAHLABATHINI-ULUNDI TRANS. ASSOCIATION	4)	Applicant Address:
			P O BOX 20 CEZA
	Existing Licence Holder: NOT APPLICABLE ID NO. NOT APPLICABLE	6)	3866 Existing Licence Holder Address: NOT APPLICABLE
7)	Type of application: ADD AUTHORISATIONS/ROUTES	8)	Operating Licence Number: LGKZN0803001495
- ,	Vehicle Type: MINIBUS	10)	1 X 15 (SEATED) + 0 (STANDING)
11)	Region: ZULULAND		
12.1	KZPRERC2797030 - ULUNDI TO MABEDLANA (LOCAL) FROM ULUNDI PLAZA TAXI RANK TURN RIGHT TO JOIN PRINCESS MAGOGO GUMEDE STREET WHICH BECOMES UMKHULUTSHANE STREET AND TURN T LOADING AND OFFLOADING ALONG THE ROAD, TURN RIGHT ON THE RESEF OFFLOADING ALONG THE ROAD AND TURN BACK TO ULUNDI PLAZA TAXI RA	O JOIN I	P734 ROAD TO NDLOVANE HIGH SCHOOL ROAD.GO STRAIGHT, ANKS TOWARDS MHLAHLANE RESERVE LOADING AND
12.2	KZPRERC2797079 - ULUNDI TO MKHAZANA (LOCAL) FROM ULUNDI PLAZA TAXI RANK TURN RIGHT TO JOIN PRINCESS MAGOGO LOADING ALONG THE ROAD STRAIGHT AND PASS MAQHINGA HIGH SCHOOL BACK TOWARDS WHITE UMFOLOZI BRIDGE TOWARDS KWAMJIBHA RESERV ROUTE.	TURN F	RIGHT TOWARDS GODLUMKHONTO PRIMARY SCHOOL AND TURN
12.3	KZPRERC2797128 - ULUNDI TO UNIT A (LOCAL) FROM ULUNDI PLAZA TAXI RANK TURN RIGHT TO JOIN PRINCESS MAGOGO MNYAMANA ROAD TURN LEFT TO JOIN MFOLOZI STREET AND TURN BACK T	AND TUI O ULUNI	RN LEFT TO JOIN KING DINIZULU STREET, TURN LEFT TO JOIN DI PLAZA TAXI RANK USING THE SAME ROUTE.
12.4	KZPRERC2797177 - ULUNDI TO UNIT C & D (LOCAL) FROM ULUNDI PLAZA TAXI RANK TURN RIGHT TO JOIN PRINCESS MAGOGO PASS UNIT C LOADING AND OFF LOADING ALONG THE ROAD PASS, PRINCE SECTION D AND TURN LEFT TO JOIN DR. DENNIS MADIDE STREET PROCEEL THE ROAD TURN RIGHT TO JON F.T MDLALOSE STREET LOADING AND OFF I USING THE SAME ROUTE.	DABULA DING TO	MANZI SCHOOL TURN RIGHT TO JOIN KING SHAKA STREET TO EMTHONJANENI STREET LOADING AND OFF LOADING ALONG
12.5	KZPRERC2797226 - ULUNDI TO MASHONA (LOCAL) FROM ULUNDI PLAZA TAXI RANK TURN RIGHT TO JOIN PRINCESS MAGOGO LOADING ALONG THE ROAD, PASS MAHLABATHINI PRIMARY SCHOOL TURN PROCEED TO ST. FRANCIS HOSPITAL AND TURN BACK TO ULUNDI PLAZA TA	RIGHT T	TO JOIN P702 LOADING AND OFF LOADING ALONG THE ROAD
12.6	KZPRERC2797275 - ULUNDI TO NKONJENI (LOCAL) FROM ULUNDI PLAZA TAXI RANK TURN RIGHT TO JOIN PRINCESS MAGOGO JOIN P244MAYIWANNE-MASHONA JUNCTION TURN RIGHT WITH D1721 TO NK PROCEED TO KWAPHINDANGENE RESERVE LOADING AND OFF LOADING AL LOADING ALONG THE ROAD, PROCEED WITH D1717 TO VEZUNYAWO AND I RANK USING THE SAME ROUTE.	ONJENI .ONG TH	HOSPITAL LOADING AND OFF LOADING ALONG THE ROAD IE ROAD, PROCEED TO KWANGILAZI STORE LOADING AND OFF
12.7	KZPRERC2797324 - ULUNDI TO NHLAZATSHE (LOCAL) FROM ULUNDI PLAZA TAXI RANK TURN RIGHT TO JOIN PRINCESS MAGOGO LEFT WITH P244 PROCEED TO MHLAHLANE RESERVE LOADING AND OFF LO NHLAZATSHE RESERVE LOADING AND OFF LOADING ALONG THE ROAD AND	ADING A	ALONG THE ROAD, PASS THWASANE HIGH SCHOOL PROCEED TO
12.8	KZPRERC2797373 - ULUNDI TO XOLO \ LOMO (LOCAL) FROM ULUNDI PLAZA TAXI RANK TURN RIGHT TO JOIN PRINCESS MAGOGO RIGHT TO JOIN P702 PROCEED AND PASS MASHONA, PASS ST FRANSIS, PA ROAD AND PROCEED TO XOLO LOADING AND OFF LOADING ALONG THE RE ALONG THE ROAD AND TURN LEFT TO XASANA RESERVE LOADING AND OFI LOMO RESERVE LOADING AND OFF LOADING ALONG THE ROAD ,PROCEED PROCEED WITH P702 AND PASS LOMO CLINIC LOADING AND OFF LOADING, WITHP702 LOADING AND OFF LOADING ALONG THE ROAD AND TURN BACK	SS KWA' DAD PRO E LOADIN TO ISIPH ALONG T	VUTHELA RESERVE, LOADING AND OFF LOADING ALONG THE OCEED TO ISPHIVA RESERVELLOMO LOADING AND OFF LOADING NG ALONG THE ROAD.AND TURN BACK TO P702 PROCEED TO HIVA RESERVE LOADING AND OFF LOADING ALONG THE ROAD THE ROAD AND PASS MTHUNZIWOXOLO SCHOOL PROCEED
12.9	KZPRERC2797422 - ULUNDI TO NTANDAKUWELA (LOCAL). FROM ULUNDI PLAZA TAXI RANK TURN RIGHT TO JOIN PRINCESS MAGOGO RIGHT TO JOIN P702 AND PROCEED TO NTANDAKUWELA RESERVE LOADINK RESERVE LOADING AND OFF LOADING ALONG THE ROAD, PROCEED TO SAI ALONG THE ROAD AND TURN BACK TO ULUNDI –PLAZA TAXI RANK USING TI	3 AND O	OFF LOADING ALONG THE ROAD, PROCEED TO MANEKWANE NE RESERVE LOADING AND OFF LOADING AND OFF LOADING
12.10	KZPRERC2797471 - ULUNDI TO WELA (LOCAL) FROM ULUNDI-PLAZA TAXI RANK TURN RIGHT TO JOIN PRINCESS MAGOOG! WITH P702 AND TURN RIGHT TO WELA RESERVE LOADING AND OFF LOADIN WITH SAME ROUTE TO ULUNDI-PLAZA TAXI RANK.		
12.11	KZPRERC2797520 - ULUNDI TO ZONDELA (LOCAL) FROM ULUNDI – PLAZA TAXI RANK TURN LEFT TO JOIN PRINCESS MAGOGO JOIN KING MPANDE STREET, PASS KING MAGEBA PUBLIC SCHOOL AND BAC	AND TU	RN LEFT TO JOIN KING ZWELITHINI ROAD, AND TURN RIGHT TO LUNDI –PLAZA TAXI RANK WITH SAME ROUTE.
12.12	KZPRERC2797569 - ULUNDI TO THOKOZA (LOCAL) FROM ULUNDI – PLAZA TAXI RANK TURN RIGHT TO JOIN PRINCESS MAGOG KING CETSHWAYO HIGHWAYP700 TURN RIGHT TOWARDS THENGISANGAY LOADING ALONG THE ROAD PROCEED TO THOKOZA RESERVE AND RETURI	PRIMA	RY SCHOOL AND PASS THOKOZA STORE LOADING AND OFF
12.13	KZPRERC2797618 - ULUNDI TO EZIHLABENI (LOCAL) FROM ULUNDI-PLAZA TAXI RANK TURN RIGHT TO JOIN PRINCESS MAGOGO JOIN KING CETSHWAYO\P700 PASS ONDINI MUSEUM TURN LEFT TO NDAYIN ULUNDI PLAZA TAXI RANK WITH SAME ROUTE.		



LGKZNG33-2022-NOV

REGION: ALL

KZPRERC2797667 - ULUNDI TO NHLUNGWANE (LOCAL)
FROM ULUNDI - PLAZA TAXI RANK TURN RIGHT TO JOIN PRINCESS MAGOGO AND TURN LEFT TO JOIN KING CETSHWAYO HIGHWAY \P700 PASS
NQUNQE PRIMARY SCHOOL, PASS MLABA TRIBAL AUTHORITY SCHOOL, TURN LEFT TO NTILINGWE RESERVE LOADING AND OFF LOADING ALONG
THE ROAD AND TURN BACK TO P700 TURN LEFT TO KWATHUTHU, PROCEED TO NKONJANE LOADING AND OFF LOADING ALONG THE ROAD, AND
TURN BACK TO P700, TURN LEFT TO NTABANKULU RESERVE LOADING AND OFF LOADING ALONG THE ROAD. TURN BACK TO P700 PROCEED TO
DINDI RESERVE WITH P700 LOADING AND OFF LOADING ALONG THE ROAD ,TURN RIGHT WITH D1702 TO NJOMELWANE RESERVE LOADING AND OFF
LOADING ALONG THE ROAD AND TURN BACK TO P700 PROCEED AND PASS NHLUNGWANE HIGH SCHOOL TURN LEFT TO ZILULWANE RESERVE
LOADING ALONG THE ROAD AND BACK TO P700 PROCEED AND TURN RIGHT WITH D1733 TO NOULWANE RESERVE LOADING AND OFF
LOADING ALONG THE ROAD AND BACK TO P700 PROCEED AND TURN LEFT WITH HLUSHWANA PRIMARY SCHOOL TO BHEKIMBAZO RESERVE AND
BACK TO ULUNDI-PLAZA TAXI RANK USING THE SAME ROUTE. 12.14

12.15 KZPRERC2797716 - ULUNDI TO OKHUKHO (LOCAL)

BACK TO ULUNDI-PLAZA TAXI RANK USING THE SAME ROUTE

FROM ULUNDI PLAZA TAXI RANK TURN RIGHT TO JOIN PRINCESS MAGOGO STREET, AND TURN LEFT TO JOIN KING DINIZULU HIGHWAY AND TURN LEFT TO KING CETSHWAYO\P700 PASS MGABABA RESERVE LOADING AND OFF LOADING ALONG THE ROAD PROCEED TO OKHUKHO MINE AND TURN BACK TO ULUNDI PLAZA TAXI RANK USING THE SAME ROUTE.

12.16

KZPRERC2797765 - ULUNDI TO DUMANENI (LOCAL) FROM ULUNDI PLAZA TAXI RANK TURN RIGHT TO JOIN PRINCESS MAGOGO STREET AND TURN LEFT TO KING CETSHWAYO\P700 AND TURN RIGHT TO DUMANENI RESERVE LOADING AND OFF LOADING ALONG THE ROAD PASS TSHENILOLWAZI SCHOOL PROCEED TO DUMANENI AND PASS KWAMAYISE STORE AND PROCEED TO EKUJULENI SCHOOL AND TURN BACK TO ULUNDI-PLAZA TAXI RANK USING THE SAME ROUTE

KZPRERC2797814 - ULUNDI TO HLOPHEKHULU (LOCAL) 12.17

FROM ULUNDI-PLAZA TAXI RANK TURN RIGHT TO PRINCESS MAGOGO STREET AND TURN LEFT TO KING DINIZULU HIGHWAY AND TURN LEFT TO KING CETSHWAYO AND TURN LEFT WITH D1700 PROCEED TO HLOPHEKHULU TURN RIGHT TO D1715 PASS KWAGIJIMA STORE AND TURN BACK AND TURN BACK AND TURN BACK AT HLOPHEKHULU RESERVE AND TURN BACK TO ULUNDI-PLAZA TAXI RANK USING THE SAME ROUTE.

12.18

KZPRERC2797863 - ULUNDI TO KWACEZA (LOCAL)
FROM ULUNDI PLAZA TAXI RANK ASSOCIATION TURN RIGHT TO JOIN PRINCESS MAGOGO STREET AND TURN RIGHT TO JOIN KING DINUZULU
HIGHWAY PROCEED TO JOIN P522,PROCEED TO MADAKA RESERVE LOADING AND OFF LOADING ALONG THE ROAD, PROCEED TO NDINDE RESERVE
LOADING AND OFF LOADING ALONG THE ROAD, PROCEED TO MAME RESERVE, LOADING AND OFF LOADING ALONG THE ROAD PROCEED WITH
P52/R66 AND TURN LEFT WITH P487 TO KWACEZA PROCEED TO PHANGODE RESERVE LOADING AND OFF LOADIND ALONG THE ROAD, PROCEED
TO EZIMFABENI RESERVE LOADING AND OFF LOADING ALONG THE ROAD, PROCEED ROAD, PROCEED TO DAMBA RESERVE LOADING AND OFF LOADING ALONG THE ROAD, PROCEED TO MILONGA RESERVE LOADING AND OFF LOADING AND HOSPITAL AND TURN BACK TO CEZA HOSPITAL, PROCEED TO MPHONGOZINI SCHOOL LOADING AND OFF LOADING ALONG THE ROAD AND BACK TO ULUNDI PLAZA TAXI RANK USING THE SAME ROUTE.

12.19

KZPRERC2797912 - ULUNDI TO ISITETEMUN IDLEBE (LOCAL)
FROM ULUNDI-TAXI RANK AND TURN RIGHT TO JOIN PRINCESS MAGOGO STREET AND TURN RIGHT TO JOIN KING DINIZULU HIGHWAY AND TURN
LEFT TO JOIN P244 AND PROCEED PASS NKONJENI AREA, AND PROCEED TO MHLAHLANE RESERVE AND TURN RIGHT TO JOIN P704 PROCEED TO
KWAMAHLEZA RESERVE AND TURN RIGHT TO JOIN 2292, PROCEED TO GOQO RESERVE, PROCEED TO KWANGENETSHENI RESERVE AND TURN BACK
TO JOIN P704, PROCEED AND PASS IDLEBE STORE AND TURN RIGHT TO D1718, PASS IDLEBE SCHOOL AND TURN RIGHT WITH 2293 PROCEED TO
OGODWENI RESERVE PROCEED TO D1718 AND TURN RIGHT WITH P704 PASS MWELASE PRIMARY SCHOOL PROCEED TO MLOVU RESERVE AND
TURN BACK WITH P704 AND TURN RIGHT WITH D1719 TO ISITETEMU RESERVE LOADING AND OFF LOADING ALONG THE ROAD AND TURN BACK TO
ULUNDI -PLAZA TAXI RANK USING THE SAME ROUTE.

12.20 KZPRERC2797961 - ULUNDI TO OSUTHU (LOCAL)

TO FROM ULUNDI PLAZA TAXI RANK TURN RIGHT TO JOIN PRINCESS MAGOGO STREET AND TURN RIGHT TO JOIN KING DINIZULU HIGHWAY PROCEED TO P522 PASS NDINDE RESERVE PROCEED PASS KWAMAME TURN LEFT WITH D1820 TO OSUTU RESERVE LOADING AND OFF LOADING ALONG THE ROAD PROCEED PASS SONKESHANA PRIMARY SCHOOL LOADING AND OFF LOADING ALONG THE ROAD ,PROCEED AND PASS OSUTHU SCHOOL LOADING AND OFF LOADING ALONG THE ROAD PROCEED AND PASS QUEEN KAMSWELI SCHOOL LOADING AND OFF LOADING ALONG THE ROAD AND PROCEED TO OSUTHU TAXI RANK LOADING AND OFF LOADING ALONG THE ROAD AND TURN BACK TO ULUNDI PLAZA TAXI RANK USING THE SAME ROUTE

12.21

KZPRERC2798010 - ULUNDI TO ESIGODIPHOLA (LOCAL)
FROM ULUNDI PLAZA TAXI RANK AND TURN RIGHT TO JOIN PRINCESS MAGOGO STREET AND TURN LEFT TO JOIN KING DINIZULU HIGHWAY AND
TURN RIGHT TO JOIN R34 LOADING AND OFF LOADING ALONG THE ROAD PROCEED AND PASS MAKHOSINI RESERVE AND TURN RIGHT TO
LANDULWAZI PRIMARY SCHOOL AND PROCEED TO ESIGODIPHOLA RESERVE LOADING AND OFF LOADING ALONG THE ROAD, PROCEED AND PASS
LANDULWAZI PRIMARY SCHOOL LOADING AND OFF LOADING ALONG THE ROAD AND TURN BACK TO ULUNDI PLAZA TAXI RANK USING THE SAME ROUTE DETAILED

KZPRERC2798059 - ULUNDI TO DENNY DALTON (LOCAL) FROM ULUNDI PLAZA TAXI RANK AND TURN RIGHT TO JOIN PRINCESS MAGOGO STREET AND TURN LEFT TO JOIN KING DINIZULU HIGHWAY PROCEED TO ULUNDI 19 WITH P52 AND TURN HIGHT TO JOIN PHINCESS MAGGIGS STREET AND TURN LEFT TO JOIN KING DINIZULU HIGHWAY
PROCEED TO ULUNDI 19 WITH P52 AND TURN RIGHT TO JOIN R34, PROCEED TO EMAKHOSINI RESERVE LOADING AND OFF LOADING ALLONG THE
PROCEED AND CROSS MAPHOMA BRIDGE PASS MPOFAZANA CRÈCHE PROCEED TO P47 AND TURN RIGHT TO DENNY DALTON PASS MDUMEZWENI
STORE LOADING AND OFF LOADING ALONG THE ROAD PROCEED AND TURN RIGHT WITH PASS BUHLEBELANGA SCHOOL LOADING AND OFF
LOADING ALONG THE ROAD AND TURN LEFT PASS MPUNGAMHLOPHE POLICE STATION LOADING AND OFF LOADING ALONG THE ROAD PASS
PENTECOSTAL CHURCH LOADING AND OFF LOADING ALONG THE ROAD PROCEED WITH D 3142 LOADING AND OFF LOADING ALONG THE ROAD AND TURN LEFT WITH D 3144 PROCEED TO EZIBOMVU RESERVE AND TURN BACK TO ULUNDI-PLAZA TAXI RANK USING THE SAME ROUTE

12.23

KZPRERC2798108 - ULUNDI TO BABANANGO (LOCAL DISTANCE)
FROM ULUNDI – PLAZA TAXI RANK AND TURN RIGHT TO JOIN PRINCESS MAGOGO STREET AND TURN LEFT TO JOIN KING DINIZULU HIGHWAY, AND
PROCEED TO ULUNDI 19 WITH R 66 TO JOIN R34 PASS EMAKHOSINI RESERVE AND TURN LEFT TO BABANANGO RESERVE WITH P432 LOADING AND
OFF LOADING ALONG THE ROAD PROCEED WITH P432 TO BABANAGO PASS KONINGSDAL FARM PROCEED AND CROSS MPEMBENI BRIDGE
PROCEED TO P250,LOADING AND OFF LOADING ALONG THE ROAD TURN RIGHT TO JOIN P48 PROCEED TO BABANANGO LOADING AND OFF LOADING ALONG THE ROAD, PASS BABANANGO VILLAGE PROCEED TO BABANANGO TAXI RANK AND TURN BACK TO ULUNDI -PLAZA TAXI RANK USING THE

KZPRERC2798157 - ULUNDI VIA KWACEZA TO VRYHEID (LONG DISTANCE) 12.24

FROM ULUNDI-PLAZA TAXI RANK TURN RIGHT TO JOIN PRINCESS MAGOGO STREET AND TURN RIGHT TO JOIN KING DINIZULU HIGHWAY PROCEED TO JOIN P522, PROCEED TO MADAKA RESERVE LOADING AND OFF LOADING ALONG THE ROAD, PROCEED TO NDINDE RESERVE LOADING AND OFF LOADING ALONG THE ROAD, PROCEED TO MAME RESERVE, LOADING AND OFF LOADING ALONG THE ROAD PROCEED WITH P522\ R66 AND TURN LOADING ALONG THE HOAD, PROCEED TO MAME RESERVE, LOADING AND OFF LOADING ALONG THE HOAD PROCEED WITH PS221 466 AND TURN LEFT TO KWA-CEZA PROCEED TO PHANGODE RESERVE, LOADING AND OFF LOADING ALONG THE ROAD, PROCEED TO EZIMFABENI RESERVE, LOADING AND OFF LOADING ALONG THE ROAD, PROCEED TO DAMBA RESERVE LOADING ALONG THE ROAD, PROCEED TO DAMBA RESERVE LOADING AND OFF LOADING ALONG THE ROAD, PROCEED TO NHLONGA RESERVE LOADING AND OFF LOADING ALONG THE ROAD, PROCEED TO KWA-BRUSH RESERVE LOADING AND OFF LOADING AND TURN BACK TO KWADUVELA USING THE SAME ROUTE.

12.25



GAZETTE LGKZNG33-2022-NOV

12.26	KZPRERC2798304 - ULUNDI TO DUNDEE (LONG DISTANCE) FROM ULUNDI TAXI RANK TURN RIGHT TO JOIN PRINCESS MAGOGO AND TURN LEFT TO JOIN KING DINIZULU HIGHWAY JOIN R66, PROCEED TO ULUNDII9 AND TURN RIGHT TO JOIN R34 PROCEED AND TURN LEFT TO JOIN R33, TURN LEFT AND PROCEED WITH R33 TO DUNDEE AND TURN RIGHT TAXI RANK. OFFLOAD AND LOAD PASSENGERS BACK TO ULUNDI USING THE SAME ROUTE.
12.27	KZPRERC2798353 - ULUNDI TO NEWCASTLE (LONG DISTANCE) FROM ULUNDI PLAZA TAXI RANK TURN RIGHT TO JOIN PRINCESS MAGOGO TURN LEFT TO JOIN KING DINUZULU HIGHWAY JOIN R66 TURN RIGHT TO JOIN R34 PROCEED AND TURN LEFT TO JOIN R 33 AND TURN LEFT PROCEED AND TURN RIGHT AT BLOOD RIVER INTERSECTION, PROCEED TURN LEFT TO JOIN P483 TURN LEFT TO JOIN N11 TURN RIGHT TO JOIN ALLEN STREET JOIN MURCHISON STREET AND TURN TO NEWCASTLE TAXI RANK USING VOORTREKKER STREET DROP PASSENGERS, PICK UP PASSENGERS AND RETURN TO ULUNDI USING THE SAME ROUTE.
12.28	KZPRERC2798402 - ULUNDI TO LADYSMITH (LONG DISTANCE) FROM ULUNDI TAXI RANK TURN RIGHT TO JOIN PRINCESS MAGOGO STREET, TURN LEFT TO JOIN KING DINUZULU HIGHWAY, PROCEED TO ULUNDI 19 TURN RIGHT TO JOIN R34, PROCEED TO R33, PROCEED TO DUNDEE PROCEED TO R602, PROCEED TO N11 BECOMING NEWCASTLE ROAD, PROCEED TO LADYSMITH TAXI RANK ON QUEEN STREET OFF LOADING AND LOADING AND BACK TO ULUNDI USING THE SAME ROUTE.
12.29	KZPRERC2798206 - ULUNDI VIA KWADUVELA TO JOHANNESBURG (LONG DISTANCE) FROM ULUNDI TAXI RANK TURN RIGHT TO JOIN PRINCESS MAGGGO STREET AND TURN RIGHT TO JOIN KING DINIZULU HIGHWAY AND TURN LEFT TO JOIN P522 PROCEED TO MADAKA RESERVE, PROCEED TO MAME RESERVE, PROCEED WITH P522/R66 AND TURN LEFT TO P487 TO KWACEZA PROCEED TO PHANGODE RESERVE, PROCEED TO EZIMFABENI RESERVE, PROCEED TO DLABANE RESERVE PROCEED, TO DAMBA RESERVE PROCEED TO NHLONGA RESERVE, PROCEED TO KWABRUSH RESERVE, TURN WITH D1722 TO RESERVE, PROCEED TO KWADUVELA RESERVE PROCEED TO THULASIZWECEZA HOSPITAL, PROCEED TO MHONGOZINI SCHOOL PROCEED TO KWADUVELA LOADING PROCEED TO P487, TURN RIGHT TO JOIN R34, AND TURN RIGHT TOWARDS VRYHEID, AND TURN LEFT TO JOIN R33 TURN RIGHT PROCEED TO JOIN N11 PROCEED TO VOLKRUST PROCEED TO R23, PROCEED TO N3, PROCEED TO M2 PROCEED TO JOIN RISSIK STREET PROCEED TO PARK CITY RANK, LOADING AND OFF LOADING ALONG THE ROAD AND TURN BACK TO ULUNDI USING THE SAME ROUTE.



LGKZNG33-2022-NOV

1)	Application Number: APP0142984	2)	Gazette Number: LGKZNG33-2022-NOV
3)	Applicant: JN MASONDO ID NO. 6603225584080	4)	Applicant Address: P.O. BOX 193
	Association: MAHLABATHINI-ULUNDI TRANS. ASSOCIATION		MAHLABATHINI
	Evicting License Helder: NOT ADDI ICADI E	•	3865 Existing Licence Holder Address:
5)	Existing Licence Holder: NOT APPLICABLE ID NO. NOT APPLICABLE	6)	NOT APPLICABLE
7)	Type of application: ADD AUTHORISATIONS/ROUTES	8)	Operating Licence Number: LGKZN0803001508
9)	Vehicle Type: MINIBUS	10)	1 X 15 (SEATED) + 0 (STANDING)
3) 11)	Region: ZULULAND	10,	1 % 10 (02/1125) 10 (01/1121114)
12.1	KZPRERC2797030 - ULUNDI TO MABEDLANA (LOCAL)		
12.1	FROM ULUNDI PLAZA TAXI RANK TURN RIGHT TO JOIN PRINCESS MAGOGO GUMEDE STREET WHICH BECOMES UMKHULUTSHANE STREET AND TURN LOADING AND OFFLOADING ALONG THE ROAD, TURN RIGHT ON THE RESE OFFLOADING ALONG THE ROAD TURN BACK TO ULUNDI PLAZA TAXI R	TO JOIN RVOIR T	P734 ROAD TO NDLOVANE HIGH SCHOOL ROAD.GO STRAIGHT, ANKS TOWARDS MHLAHLANE RESERVE LOADING AND
12.2	KZPRERC2797079 - ULUNDI TO MKHAZANA (LOCAL) FROM ULUNDI PLAZA TAXI RANK TURN RIGHT TO JOIN PRINCESS MAGOGO	CDOSS	KING DINIZULU STRAIGHT TO MKHAZANE LOADING AND OEE
	LOADING ALONG THE ROAD STRAIGHT AND PASS MAQHINGA HIGH SCHOO BACK TOWARDS WHITE UMFOLOZI BRIDGE TOWARDS KWAMJIBHA RESERV ROUTE.	L TURN	RIGHT TOWARDS GODLUMKHONTO PRIMARY SCHOOL AND TURN
12.3	KZPRERC2797128 - ULUNDI TO UNIT A (LOCAL) FROM ULUNDI PLAZA TAXI RANK TURN RIGHT TO JOIN PRINCESS MAGOGO	AND TU	IRN LEET TO JOIN KING DINIZULU STREET. TURN LEET TO JOIN
	MNYAMANA ROAD TURN LEFT TO JOIN MFOLOZI STREET AND TURN BACK		
12.4	KZPRERC2797177 - ULUNDI TO UNIT C & D (LOCAL) FROM ULUNDI PLAZA TAXI RANK TURN RIGHT TO JOIN PRINCESS MAGOGO	STREE	T AND TURN LEFT JOIN KING 7WELITHINI STREET PROCEED AND
	PASS UNIT C LOADING AND OFF LOADING ALONG THE ROAD PASS, PRINCE	DABUL	AMANZI SCHOOL TURN RIGHT TO JOIN KING SHAKA STREET TO
	SECTION D AND TURN LEFT TO JOIN DR. DENNIS MADIDE STREET PROCEE THE ROAD TURN RIGHT TO JON F.T MDLALOSE STREET LOADING AND OFF		
	USING THE SAME ROUTE.		
12.5	KZPRERC2797226 - ULUNDI TO MASHONA (LOCAL) FROM ULUNDI PLAZA TAXI RANK TURN RIGHT TO JOIN PRINCESS MAGOGO	AND TU	IRN RIGHT TO JOIN KING DINIZULU ROAD LOADING AND OFF
	LOADING ALONG THE ROAD, PASS MAHLABATHINI PRIMARY SCHOOL TURN PROCEED TO ST. FRANCIS HOSPITAL AND TURN BACK TO ULUNDI PLAZA T	RIGHT '	TO JOIN P702 LOADING AND OFF LOADING ALONG THE ROAD
12.6	KZPRERC2797275 - ULUNDI TO NKONJENI (LOCAL)	AA HANI	COSING THE SAME HOUTE.
	FROM ULUNDI PLAZA TAXI RANK TURN RIĞHT TO JOIN PRINCESS MAGOGO JOIN P244/MAYIWANE-MASHONA JUNCTION TURN RIGHT WITH D1721 TO NI PROCEED TO KWAPHINDANGENE RESERVE LOADING AND OFF LOADING A LOADING ALONG THE ROAD, PROCEED WITH D1717 TO VEZUNYAWO AND RANK USING THE SAME ROUTE.	KONJENI LONG TH	HOSPITAL LOADING AND OFF LOADING ALONG THE ROAD HE ROAD, PROCEED TO KWANGILAZI STORE LOADING AND OFF
12.7	KZPRERC2797324 - ULUNDI TO NHLAZATSHE (LOCAL)		
	FROM ULUNDI PLAZA TAXI RANK TURN RIGHT TO JOIN PRINCESS MAGOGO LEFT WITH P244 PROCEED TO MHLAHLANE RESERVE LOADING AND OFF LO		
	NHLAZATSHE RESERVE LOADING AND OFF LOADING ALONG THE ROAD AN		
12.8	KZPRERC2797373 - ULUNDI TO XOLO \ LOMO (LOCAL) FROM ULUNDI PLAZA TAXI RANK TURN RIGHT TO JOIN PRINCESS MAGOGO RIGHT TO JOIN P702 PROCEED AND PASS MASHONA, PASS ST FRANSIS, PA ROAD AND PROCEED TO XOLO LOADING AND OFF LOADING ALONG THE R ALONG THE ROAD AND TURN LEFT TO XASANA RESERVE LOADING AND OF LOMO RESERVE LOADING AND OFF LOADING ALONG THE ROAD, PROCEED PROCEED WITH P702 AND PASS LOMO CLINIC LOADING AND OFF LOADING WITHP702 LOADING AND OFF LOADING ALONG THE ROAD AND TURN BACK	ASS KWA OAD PR FF LOAD! TO ISIP ALONG	NUTHELA RESERVE, LOADING AND OFF LOADING ALONG THE IOCEED TO ISPHIVA RESERVELOMO LOADING AND OFF LOADING ING ALONG THE ROAD.AND TURN BACK TO P702 PROCEED TO HIVA RESERVE LOADING AND OFF LOADING ALONG THE ROAD THE ROAD AND PASS MTHUNZIWOXOLO SCHOOL PROCEED
12.9	KZPRERC2797422 - ULUNDI TO NTANDAKUWELA (LOCAL).	CTDEE	F AND THERN DIGHT TO JOIN WING DINIZHI HARROWAY THERN
	FROM ULUNDI PLAZA TAXI RANK TURN RIGHT TO JOIN PRINCESS MAGOGO RIGHT TO JOIN P702 AND PROCEED TO NTANDAKUWELA RESERVE LOADIN		
	RESERVE LOADING AND OFF LOADING ALONG THE ROAD, PROCEED TO SA ALONG THE ROAD AND TURN BACK TO ULUNDI –PLAZA TAXI RANK USING T		
12.10	KZPRERC2797471 - ULUNDI TO WELA (LOCAL)		
	FROM ULUNDI-PLAZA TAXI RANK TURN RIGHT TO JOIN PRINCESS MAGOOG WITH P702 AND TURN RIGHT TO WELA RESERVE LOADING AND OFF LOADII		
	WITH SAME ROUTE TO ULUNDI-PLAZA TAXI RANK.	.a /LOI	TO THE TOTAL PROPERTY OF THE PROPERTY OF THE PARTY OF THE
12.11	KZPRERC2797520 - ULUNDI TO ZONDELA (LOCAL) FROM ULUNDI – PLAZA TAXI RANK TURN LEFT TO JOIN PRINCESS MAGOGO JOIN KING MPANDE STREET, PASS KING MAGEBA PUBLIC SCHOOL AND BA		
12.12	KZPRERC2797569 - ULUNDI TO THOKOZA (LOCAL)	O OTDE	ET AND THERM FET TO JOIN WING DINIZULA TURNIFET TO JOIN
	FROM ULUNDI – PLAZA TAXI RANK TURN RIGHT TO JOIN PRINCESS MAGOG KING CETSHWAYO HIGHWAYYP700 TURN RIGHT TOWARDS THENGISANGAY LOADING ALONG THE ROAD PROCEED TO THOKOZA RESERVE AND RETUR	E PRIMA	ARY SCHOOL AND PASS THOKOZA STORE LOADING AND OFF
12.13	KZPRERC2797618 - ULUNDI TO EZIHLABENI (LOCAL) FROM ULUNDI-PLAZA TAXI RANK TURN RIGHT TO JOIN PRINCESS MAGOGO JOIN KING CETSHWAYO\P700 PASS ONDINI MUSEUM TURN LEFT TO NDAYII ULUNDI PLAZA TAXI RANK WITH SAME ROUTE.		
	<u>'</u>		



LGKZNG33-2022-NOV

REGION: ALL

12.14

KZPRERC2797667 - ULUNDI TO NHLUNGWANE (LOCAL)
FROM ULUNDI - PLAZA TAXI RANK TURN RIGHT TO JOIN PRINCESS MAGOGO AND TURN LEFT TO JOIN KING CETSHWAYO HIGHWAY \P700 PASS
NQUNQE PRIMARY SCHOOL, PASS MLABA TRIBAL AUTHORITY SCHOOL, TURN LEFT TO NTILINGWE RESERVE LOADING AND OFF LOADING ALONG
THE ROAD AND TURN BACK TO P700 TURN LEFT TO KWATHUTHU, PROCEED TO NKONJANE LOADING AND OFF LOADING ALONG THE ROAD, AND
TURN BACK TO P700, TURN LEFT TO NTABANKULU RESERVE LOADING AND OFF LOADING ALONG THE ROAD. TURN BACK TO P700 PROCEED TO
DINDI RESERVE WITH P700 LOADING AND OFF LOADING ALONG THE ROAD, TURN RIGHT WITH D1702 TO NJOMELWANE RESERVE LOADING AND OFF
LOADING ALONG THE ROAD AND TURN BACK TO P700 PROCEED AND PASS NHLUNGWANE HIGH SCHOOL TURN LEFT TO ZILULWANE RESERVE
LOADING ALONG THE ROAD AND BACK TO P700 PROCEED AND TURN RIGHT WITH D1733 TO NOULWANE RESERVE LOADING AND OFF
LOADING ALONG THE ROAD AND BACK TO P700 PROCEED AND TURN LEFT WITH HLUSHWANA PRIMARY SCHOOL TO BHEKIMBAZO RESERVE AND
BACK TO ULUNDI-PLAZA TAXI RANK USING THE SAME ROUTE. BACK TO ULUNDI-PLAZA TAXI RANK USING THE SAME ROUTE

12.15 KZPRERC2797716 - ULUNDI TO OKHUKHO (LOCAL)

FROM ULUNDI PLAZA TAXI RANK TURN RIGHT TO JOIN PRINCESS MAGOGO STREET, AND TURN LEFT TO JOIN KING DINIZULU HIGHWAY AND TURN LEFT TO KING CETSHWAYO\P700 PASS MGABABA RESERVE LOADING AND OFF LOADING ALONG THE ROAD PROCEED TO OKHUKHO MINE AND TURN BACK TO ULUNDI PLAZA TAXI RANK USING THE SAME ROUTE.

12.16

KZPRERC2797765 - ULUNDI TO DUMANENI (LOCAL) FROM ULUNDI PLAZA TAXI RANK TURN RIGHT TO JOIN PRINCESS MAGOGO STREET AND TURN LEFT TO KING CETSHWAYO\P700 AND TURN RIGHT TO DUMANENI RESERVE LOADING AND OFF LOADING ALONG THE ROAD PASS TSHENILOLWAZI SCHOOL PROCEED TO DUMANENI AND PASS KWAMAYISE STORE AND PROCEED TO EKUJULENI SCHOOL AND TURN BACK TO ULUNDI-PLAZA TAXI RANK USING THE SAME ROUTE

KZPRERC2797814 - ULUNDI TO HLOPHEKHULU (LOCAL) 12.17

FROM ULUNDI-PLAZA TAXI RANK TURN RIGHT TO PRINCESS MAGOGO STREET AND TURN LEFT TO KING DINIZULU HIGHWAY AND TURN LEFT TO KING CETSHWAYO AND TURN LEFT WITH D1700 PROCEED TO HLOPHEKHULU TURN RIGHT TO D1715 PASS KWAGIJIMA STORE AND TURN BACK AND TURN BACK AND TURN BACK AT HLOPHEKHULU RESERVE AND TURN BACK TO ULUNDI-PLAZA TAXI RANK USING THE SAME ROUTE.

12.18

KZPRERC2797863 - ULUNDI TO KWACEZA (LOCAL)
FROM ULUNDI PLAZA TAXI RANK ASSOCIATION TURN RIGHT TO JOIN PRINCESS MAGOGO STREET AND TURN RIGHT TO JOIN KING DINUZULU
HIGHWAY PROCEED TO JOIN P522,PROCEED TO MADAKA RESERVE LOADING AND OFF LOADING ALONG THE ROAD, PROCEED TO NDINDE RESERVE
LOADING AND OFF LOADING ALONG THE ROAD, PROCEED TO MAME RESERVE, LOADING AND OFF LOADING ALONG THE ROAD PROCEED WITH
P52/R66 AND TURN LEFT WITH P487 TO KWACEZA PROCEED TO PHANGODE RESERVE LOADING AND OFF LOADIND ALONG THE ROAD, PROCEED
TO EZIMFABENI RESERVE LOADING AND OFF LOADING ALONG THE ROAD, PROCEED ROAD, PROCEED TO DAMBA RESERVE LOADING AND OFF LOADING ALONG THE ROAD, PROCEED TO MILONGA RESERVE LOADING AND OFF LOADING AND HOSPITAL AND TURN BACK TO CEZA HOSPITAL, PROCEED TO MPHONGOZINI SCHOOL LOADING AND OFF LOADING ALONG THE ROAD AND BACK TO ULUNDI PLAZA TAXI RANK USING THE SAME ROUTE.

12.19

KZPRERC2797912 - ULUNDI TO ISITETEMUN IDLEBE (LOCAL)
FROM ULUNDI-TAXI RANK AND TURN RIGHT TO JOIN PRINCESS MAGOGO STREET AND TURN RIGHT TO JOIN KING DINIZULU HIGHWAY AND TURN
LEFT TO JOIN P244 AND PROCEED PASS NKONJENI AREA, AND PROCEED TO MHLAHLANE RESERVE AND TURN RIGHT TO JOIN P704 PROCEED TO
KWAMAHLEZA RESERVE AND TURN RIGHT TO JOIN 2292, PROCEED TO GOQO RESERVE, PROCEED TO KWANGENETSHENI RESERVE AND TURN BACK
TO JOIN P704, PROCEED AND PASS IDLEBE STORE AND TURN RIGHT TO D1718, PASS IDLEBE SCHOOL AND TURN RIGHT WITH 2293 PROCEED TO
OGODWENI RESERVE PROCEED TO D1718 AND TURN RIGHT WITH P704 PASS MWELASE PRIMARY SCHOOL PROCEED TO MLOVU RESERVE AND
TURN BACK WITH P704 AND TURN RIGHT WITH D1719 TO ISITETEMU RESERVE LOADING AND OFF LOADING ALONG THE ROAD AND TURN BACK TO
ULUNDI -PLAZA TAXI RANK USING THE SAME ROUTE.

12.20 KZPRERC2797961 - ULUNDI TO OSUTHU (LOCAL)

TO FROM ULUNDI PLAZA TAXI RANK TURN RIGHT TO JOIN PRINCESS MAGOGO STREET AND TURN RIGHT TO JOIN KING DINIZULU HIGHWAY PROCEED TO P522 PASS NDINDE RESERVE PROCEED PASS KWAMAME TURN LEFT WITH D1820 TO OSUTU RESERVE LOADING AND OFF LOADING ALONG THE ROAD PROCEED PASS SONKESHANA PRIMARY SCHOOL LOADING AND OFF LOADING ALONG THE ROAD ,PROCEED AND PASS OSUTHU SCHOOL LOADING AND OFF LOADING ALONG THE ROAD PROCEED AND PASS QUEEN KAMSWELI SCHOOL LOADING AND OFF LOADING ALONG THE ROAD AND PROCEED TO OSUTHU TAXI RANK LOADING AND OFF LOADING ALONG THE ROAD AND TURN BACK TO ULUNDI PLAZA TAXI RANK USING THE SAME ROUTE

12.21

KZPRERC2798010 - ULUNDI TO ESIGODIPHOLA (LOCAL)
FROM ULUNDI PLAZA TAXI RANK AND TURN RIGHT TO JOIN PRINCESS MAGOGO STREET AND TURN LEFT TO JOIN KING DINIZULU HIGHWAY AND
TURN RIGHT TO JOIN R34 LOADING AND OFF LOADING ALONG THE ROAD PROCEED AND PASS MAKHOSINI RESERVE AND TURN RIGHT TO
LANDULWAZI PRIMARY SCHOOL AND PROCEED TO ESIGODIPHOLA RESERVE LOADING AND OFF LOADING ALONG THE ROAD, PROCEED AND PASS
LANDULWAZI PRIMARY SCHOOL LOADING AND OFF LOADING ALONG THE ROAD AND TURN BACK TO ULUNDI PLAZA TAXI RANK USING THE SAME ROUTE DETAILED

KZPRERC2798059 - ULUNDI TO DENNY DALTON (LOCAL) FROM ULUNDI PLAZA TAXI RANK AND TURN RIGHT TO JOIN PRINCESS MAGOGO STREET AND TURN LEFT TO JOIN KING DINIZULU HIGHWAY PROCEED TO ULUNDI 19 WITH P52 AND TURN HIGHT TO JOIN PHINCESS MAGGIGS STREET AND TURN LEFT TO JOIN KING DINIZULU HIGHWAY
PROCEED TO ULUNDI 19 WITH P52 AND TURN RIGHT TO JOIN R34, PROCEED TO EMAKHOSINI RESERVE LOADING AND OFF LOADING ALLONG THE
PROCEED AND CROSS MAPHOMA BRIDGE PASS MPOFAZANA CRÈCHE PROCEED TO P47 AND TURN RIGHT TO DENNY DALTON PASS MDUMEZWENI
STORE LOADING AND OFF LOADING ALONG THE ROAD PROCEED AND TURN RIGHT WITH PASS BUHLEBELANGA SCHOOL LOADING AND OFF
LOADING ALONG THE ROAD AND TURN LEFT PASS MPUNGAMHLOPHE POLICE STATION LOADING AND OFF LOADING ALONG THE ROAD PASS
PENTECOSTAL CHURCH LOADING AND OFF LOADING ALONG THE ROAD PROCEED WITH D 3142 LOADING AND OFF LOADING ALONG THE ROAD AND TURN LEFT WITH D 3144 PROCEED TO EZIBOMVU RESERVE AND TURN BACK TO ULUNDI-PLAZA TAXI RANK USING THE SAME ROUTE

12.23

KZPRERC2798108 - ULUNDI TO BABANANGO (LOCAL DISTANCE)
FROM ULUNDI – PLAZA TAXI RANK AND TURN RIGHT TO JOIN PRINCESS MAGOGO STREET AND TURN LEFT TO JOIN KING DINIZULU HIGHWAY, AND
PROCEED TO ULUNDI 19 WITH R 66 TO JOIN R34 PASS EMAKHOSINI RESERVE AND TURN LEFT TO BABANANGO RESERVE WITH P432 LOADING AND
OFF LOADING ALONG THE ROAD PROCEED WITH P432 TO BABANAGO PASS KONINGSDAL FARM PROCEED AND CROSS MPEMBENI BRIDGE
PROCEED TO P250,LOADING AND OFF LOADING ALONG THE ROAD TURN RIGHT TO JOIN P48 PROCEED TO BABANANGO LOADING AND OFF LOADING ALONG THE ROAD, PASS BABANANGO VILLAGE PROCEED TO BABANANGO TAXI RANK AND TURN BACK TO ULUNDI -PLAZA TAXI RANK USING THE

KZPRERC2798157 - ULUNDI VIA KWACEZA TO VRYHEID (LONG DISTANCE) 12.24

FROM ULUNDI-PLAZA TAXI RANK TURN RIGHT TO JOIN PRINCESS MAGOGO STREET AND TURN RIGHT TO JOIN KING DINIZULU HIGHWAY PROCEED TO JOIN P522, PROCEED TO MADAKA RESERVE LOADING AND OFF LOADING ALONG THE ROAD, PROCEED TO NDINDE RESERVE LOADING AND OFF LOADING ALONG THE ROAD, PROCEED TO MAME RESERVE, LOADING AND OFF LOADING ALONG THE ROAD PROCEED WITH P522\ R66 AND TURN LOADING ALONG THE HOAD, PROCEED TO MAME RESERVE, LOADING AND OFF LOADING ALONG THE HOAD PROCEED WITH PS221 466 AND TURN LEFT TO KWA-CEZA PROCEED TO PHANGODE RESERVE, LOADING AND OFF LOADING ALONG THE ROAD, PROCEED TO EZIMFABENI RESERVE, LOADING AND OFF LOADING ALONG THE ROAD, PROCEED TO DAMBA RESERVE LOADING ALONG THE ROAD, PROCEED TO DAMBA RESERVE LOADING AND OFF LOADING ALONG THE ROAD, PROCEED TO NHLONGA RESERVE LOADING AND OFF LOADING ALONG THE ROAD, PROCEED TO KWA-BRUSH RESERVE LOADING AND OFF LOADING AND TURN BACK TO KWADUVELA USING THE SAME ROUTE.

12.25



LGKZNG33-2022-NOV

12.		KZPRERC2798304 - ULUNDI TO DUNDEE (LONG DISTANCE) FROM ULUNDI TAXI RANK TURN RIGHT TO JOIN PRINCESS MAGOGO AND TURN LEFT TO JOIN KING DINIZULU HIGHWAY JOIN R66, PROCEED TO ULUNDI19 AND TURN RIGHT TO JOIN R34 PROCEED AND TURN LEFT TO JOIN R33, TURN LEFT AND PROCEED WITH R33 TO DUNDEE AND TURN RIGHT TAXI RANK. OFFLOAD AND LOAD PASSENGERS BACK TO ULUNDI USING THE SAME ROUTE.	
12		KZPRERC2798353 - ULUNDI TO NEWCASTLE (LONG DISTANCE) FROM ULUNDI PLAZA TAXI RANK TURN RIGHT TO JOIN PRINCESS MAGOGO TURN LEFT TO JOIN KING DINUZULU HIGHWAY JOIN R66 TURN RIGHT TO JOIN R34 PROCEED AND TURN LEFT TO JOIN R 33 AND TURN LEFT PROCEED AND TURN RIGHT AT BLOOD RIVER INTERSECTION, PROCEED TURN LEFT TO JOIN P483 TURN LEFT TO JOIN N11 TURN RIGHT TO JOIN ALLEN STREET JOIN MURCHISON STREET AND TURN TO NEWCASTLE TAXI RANK USING VOORTREKKER STREET DROP PASSENGERS, PICK UP PASSENGERS AND RETURN TO ULUNDI USING THE SAME ROUTE.	
12	12.28 KZPRERC2798402 - ULUNDI TO LADYSMITH (LONG DISTANCE) FROM ULUNDI TAXI RANK TURN RIGHT TO JOIN PRINCESS MAGOGO STREET, TURN LEFT TO JOIN KING DINUZULU HIGHWAY, PROCE 19 TURN RIGHT TO JOIN R34, PROCEED TO R33, PROCEED TO DUNDEE PROCEED TO R602, PROCEED TO N11 BECOMING NEWCASTLE I PROCEED TO LADYSMITH TAXI RANK ON QUEEN STREET OFF LOADING AND LOADING AND BACK TO ULUNDI USING THE SAME ROUTE.		
12		KZPRERC2798206 - ULUNDI VIA KWADUVELA TO JOHANNESBURG (LONG DISTANCE) FROM ULUNDI TAXI RANK TURN RIGHT TO JOIN PRINCESS MAGOGO STREET AND TURN RIGHT TO JOIN KING DINIZULU HIGHWAY AND TURN LEFT TO JOIN P522 PROCEED TO MADAKA RESERVE, PROCEED TO MAME RESERVE, PROCEED WITH P522/R66 AND TURN LEFT TO P487 TO KWACEZA PROCEED TO PHANGODE RESERVE, PROCEED TO EZIMFABENI RESERVE, PROCEED TO DLABANE RESERVE PROCEED, TO DAMBA RESERVE PROCEED TO NHLONGA RESERVE, PROCEED TO KWABRUSH RESERVE, TURN WITH D1722 TO RESERVE, PROCEED TO KWADUVELA RESERVE PROCEED TO THULASIZWEVCEZA HOSPITAL, PROCEED TO MHONGOZINI SCHOOL PROCEED TO KWADUVELA LOADING PROCEED TO P487, TURN RIGHT TO JOIN R34, AND TURN RIGHT TOWARDS VRYHEID, AND TURN LEFT TO JOIN R33 TURN RIGHT PROCEED TO JOIN N11 PROCEED TO VOLKRUST PROCEED TO R23, PROCEED TO N3, PROCEED TO M2 PROCEED TO JOIN RISSIK STREET PROCEED TO PARK CITY RANK, LOADING AND OFF LOADING ALONG THE ROAD AND TURN BACK TO ULUNDI USING THE SAME ROUTE.	



LGKZNG33-2022-NOV

REGION: ALL

1)	Application Number: APP0142986	2)	Gazette Number: LGKZNG33-2022-NOV
3)	Applicant: BS ZWANE ID NO. 6312175588089 Association: MAHLABATHINI-ULUNDI TRANS. ASSOCIATION	4)	Applicant Address: P O BOX 430 MAHLABATHINI 3865
5)	Existing Licence Holder: NOT APPLICABLE ID NO. NOT APPLICABLE	6)	Existing Licence Holder Address: NOT APPLICABLE
7)	Type of application: ADD AUTHORISATIONS/ROUTES	8)	Operating Licence Number: LGKZN0803001590
9)	Vehicle Type: MINIBUS	10)	1 X 15 (SEATED) + 0 (STANDING)
11)	Region: ZULULAND		
12.1	KZPRERC2797030 - ULUNDI TO MABEDLANA (LOCAL) FROM ULUNDI PLAZA TAXI RANK TURN RIGHT TO JOIN PRINCESS MAGOGO GUMEDE STREET WHICH BECOMES UMKHULUTSHANE STREET AND TURN T LOADING AND OFFLOADING ALONG THE ROAD, TURN RIGHT ON THE RESEF OFFLOADING ALONG THE ROAD AND TURN BACK TO ULUNDI PLAZA TAXI RA	TO JOIN RVOIR TA	P734 ROAD TO NDLOVANE HIGH SCHOOL ROAD.GO STRAIGHT, ANKS TOWARDS MHLAHLANE RESERVE LOADING AND
12.2	KZPRERC2797079 - ULUNDI TO MKHAZANA (LOCAL) FROM ULUNDI PLAZA TAXI RANK TURN RIGHT TO JOIN PRINCESS MAGOGO LOADING ALONG THE ROAD STRAIGHT AND PASS MAQHINGA HIGH SCHOOL BACK TOWARDS WHITE UMFOLOZI BRIDGE TOWARDS KWAMJIBHA RESERV ROUTE.	L TURN F	RIGHT TOWARDS GODLUMKHONTO PRIMARY SCHOOL AND TURN
12.3	KZPRERC2797128 - ULUNDI TO UNIT A (LOCAL) FROM ULUNDI PLAZA TAXI RANK TURN RIGHT TO JOIN PRINCESS MAGOGO MNYAMANA ROAD TURN LEFT TO JOIN MFOLOZI STREET AND TURN BACK T		
12.4	KZPRERC2797177 - ULUNDI TO UNIT C & D (LOCAL) FROM ULUNDI PLAZA TAXI RANK TURN RIGHT TO JOIN PRINCESS MAGOGO PASS UNIT C LOADING AND OFF LOADING ALONG THE ROAD PASS, PRINCE SECTION D AND TURN LEFT TO JOIN DR. DENNIS MADIDE STREET PROCEEL THE ROAD TURN RIGHT TO JON F.T MDLALOSE STREET LOADING AND OFF USING THE SAME ROUTE.	DABULA DING TO	MANZI SCHOOL TURN RIGHT TO JOIN KING SHAKA STREET TO EMTHONJANENI STREET LOADING AND OFF LOADING ALONG
12.5	KZPRERC2797226 - ULUNDI TO MASHONA (LOCAL) FROM ULUNDI PLAZA TAXI RANK TURN RIGHT TO JOIN PRINCESS MAGOGO LOADING ALONG THE ROAD, PASS MAHLABATHINI PRIMARY SCHOOL TURN PROCEED TO ST. FRANCIS HOSPITAL AND TURN BACK TO ULUNDI PLAZA TA	RIGHT 1	O JOIN P702 LOADING AND OFF LOADING ALONG THE ROAD
12.6	KZPRERC2797275 - ULUNDI TO NKONJENI (LOCAL) FROM ULUNDI PLAZA TAXI RANK TURN RIGHT TO JOIN PRINCESS MAGOGO JOIN P244MAYIWANE-MASHONA JUNCTION TURN RIGHT WITH D1721 TO NK PROCEED TO KWAPHINDANGENE RESERVE LOADING AND OFF LOADING AL LOADING ALONG THE ROAD, PROCEED WITH D1717 TO VEZUNYAWO AND I RANK USING THE SAME ROUTE.	ONJENI ONG TH	HOSPITAL LOADING AND OFF LOADING ALONG THE ROAD IE ROAD, PROCEED TO KWANGILAZI STORE LOADING AND OFF
12.7	KZPRERC2797324 - ULUNDI TO NHLAZATSHE (LOCAL) FROM ULUNDI PLAZA TAXI RANK TURN RIGHT TO JOIN PRINCESS MAGOGO LEFT WITH P244 PROCEED TO MHLAHLANE RESERVE LOADING AND OFF LO NHLAZATSHE RESERVE LOADING AND OFF LOADING ALONG THE ROAD AND	DADING A	ALONG THE ROAD, PASS THWASANE HIGH SCHOOL PROCEED TO
12.8	KZPRERC2797373 - ULUNDI TO XOLO \ LOMO (LOCAL) FROM ULUNDI PLAZA TAXI RANK TURN RIGHT TO JOIN PRINCESS MAGOGO RIGHT TO JOIN P702 PROCEED AND PASS MASHONA, PASS ST FRANSIS, PA ROAD AND PROCEED TO XOLO LOADING AND OFF LOADING ALONG THE RO ALONG THE ROAD AND TURN LEFT TO XASANA RESERVE LOADING AND OF LOMO RESERVE LOADING AND OFF LOADING ALONG THE ROAD, PROCEED PROCEED WITH P702 AND PASS LOMO CLINIC LOADING AND OFF LOADING WITHP702 LOADING AND OFF LOADING ALONG THE ROAD AND TURN BACK	SS KWA DAD PRO F LOADII TO ISIPI ALONG	VUTHELA RESERVE, LOADING AND OFF LOADING ALONG THE OCEED TO ISPHIVA RESERVELLOMO LOADING AND OFF LOADING NG ALONG THE ROAD.AND TURN BACK TO P702 PROCEED TO HIVA RESERVE LOADING AND OFF LOADING ALONG THE ROAD ITHE ROAD AND PASS MTHUNZIWOXOLO SCHOOL PROCEED
12.9	KZPRERC2797422 - ULUNDI TO NTANDAKUWELA (LOCAL). FROM ULUNDI PLAZA TAXI RANK TURN RIGHT TO JOIN PRINCESS MAGOGO RIGHT TO JOIN P702 AND PROCEED TO NTANDAKUWELA RESERVE LOADIN RESERVE LOADING AND OFF LOADING ALONG THE ROAD, PROCEED TO SA ALONG THE ROAD AND TURN BACK TO ULUNDI –PLAZA TAXI RANK USING T	g and o Ngoyan	FF LOADING ALONG THE ROAD, PROCEED TO MANEKWANE IE RESERVE LOADING AND OFF LOADING AND OFF LOADING
12.10	KZPRERC2797471 - ULUNDI TO WELA (LOCAL) FROM ULUNDI-PLAZA TAXI RANK TURN RIGHT TO JOIN PRINCESS MAGOOGI WITH P702 AND TURN RIGHT TO WELA RESERVE LOADING AND OFF LOADIN WITH SAME ROUTE TO ULUNDI-PLAZA TAXI RANK.		
12.11	KZPRERC2797520 - ULUNDI TO ZONDELA (LOCAL) FROM ULUNDI – PLAZA TAXI RANK TURN LEFT TO JOIN PRINCESS MAGOGO JOIN KING MPANDE STREET, PASS KING MAGEBA PUBLIC SCHOOL AND BAC		
12.12	KZPRERC2797569 - ULUNDI TO THOKOZA (LOCAL) FROM ULUNDI – PLAZA TAXI RANK TURN RIGHT TO JOIN PRINCESS MAGOG KING CETSHWAYO HIGHWAYP700 TURN RIGHT TOWARDS THENGISANGAYI LOADING ALONG THE ROAD PROCEED TO THOKOZA RESERVE AND RETURI	E PRIMA	RY SCHOOL AND PASS THOKOZA STORE LOADING AND OFF
12.13	KZPRERC2797618 - ULUNDI TO EZIHLABENI (LOCAL) FROM ULUNDI-PLAZA TAXI RANK TURN RIGHT TO JOIN PRINCESS MAGOGO JOIN KING CETSHWAYO\P700 PASS ONDINI MUSEUM TURN LEFT TO NDAYIN ULUNDI PLAZA TAXI RANK WITH SAME ROUTE.		



LGKZNG33-2022-NOV

REGION: ALL

KZPRERC2797667 - ULUNDI TO NHLUNGWANE (LOCAL)
FROM ULUNDI - PLAZA TAXI RANK TURN RIGHT TO JOIN PRINCESS MAGOGO AND TURN LEFT TO JOIN KING CETSHWAYO HIGHWAY \P700 PASS
NQUNQE PRIMARY SCHOOL, PASS MLABA TRIBAL AUTHORITY SCHOOL, TURN LEFT TO NTILINGWE RESERVE LOADING AND OFF LOADING ALONG
THE ROAD AND TURN BACK TO P700 TURN LEFT TO KWATHUTHU, PROCEED TO NKONJANE LOADING AND OFF LOADING ALONG THE ROAD, AND
TURN BACK TO P700, TURN LEFT TO NTABANKULU RESERVE LOADING AND OFF LOADING ALONG THE ROAD. TURN BACK TO P700 PROCEED TO
DINDI RESERVE WITH P700 LOADING AND OFF LOADING ALONG THE ROAD ,TURN RIGHT WITH D1702 TO NJOMELWANE RESERVE LOADING AND OFF
LOADING ALONG THE ROAD AND TURN BACK TO P700 PROCEED AND PASS NHLUNGWANE HIGH SCHOOL TURN LEFT TO ZILULWANE RESERVE
LOADING ALONG THE ROAD AND BACK TO P700 PROCEED AND TURN RIGHT WITH D1733 TO NOULWANE RESERVE LOADING AND OFF
LOADING ALONG THE ROAD AND BACK TO P700 PROCEED AND TURN LEFT WITH HLUSHWANA PRIMARY SCHOOL TO BHEKIMBAZO RESERVE AND
BACK TO ULUNDI-PLAZA TAXI RANK USING THE SAME ROUTE. 12.14

12.15 KZPRERC2797716 - ULUNDI TO OKHUKHO (LOCAL)

BACK TO ULUNDI-PLAZA TAXI RANK USING THE SAME ROUTE

FROM ULUNDI PLAZA TAXI RANK TURN RIGHT TO JOIN PRINCESS MAGOGO STREET, AND TURN LEFT TO JOIN KING DINIZULU HIGHWAY AND TURN LEFT TO KING CETSHWAYO\P700 PASS MGABABA RESERVE LOADING AND OFF LOADING ALONG THE ROAD PROCEED TO OKHUKHO MINE AND TURN BACK TO ULUNDI PLAZA TAXI RANK USING THE SAME ROUTE.

12.16

KZPRERC2797765 - ULUNDI TO DUMANENI (LOCAL) FROM ULUNDI PLAZA TAXI RANK TURN RIGHT TO JOIN PRINCESS MAGOGO STREET AND TURN LEFT TO KING CETSHWAYO\P700 AND TURN RIGHT TO DUMANENI RESERVE LOADING AND OFF LOADING ALONG THE ROAD PASS TSHENILOLWAZI SCHOOL PROCEED TO DUMANENI AND PASS KWAMAYISE STORE AND PROCEED TO EKUJULENI SCHOOL AND TURN BACK TO ULUNDI-PLAZA TAXI RANK USING THE SAME ROUTE

KZPRERC2797814 - ULUNDI TO HLOPHEKHULU (LOCAL) 12.17

FROM ULUNDI-PLAZA TAXI RANK TURN RIGHT TO PRINCESS MAGOGO STREET AND TURN LEFT TO KING DINIZULU HIGHWAY AND TURN LEFT TO KING CETSHWAYO AND TURN LEFT WITH D1700 PROCEED TO HLOPHEKHULU TURN RIGHT TO D1715 PASS KWAGIJIMA STORE AND TURN BACK AND TURN BACK AND TURN BACK AT HLOPHEKHULU RESERVE AND TURN BACK TO ULUNDI-PLAZA TAXI RANK USING THE SAME ROUTE.

12.18

KZPRERC2797863 - ULUNDI TO KWACEZA (LOCAL)
FROM ULUNDI PLAZA TAXI RANK ASSOCIATION TURN RIGHT TO JOIN PRINCESS MAGOGO STREET AND TURN RIGHT TO JOIN KING DINUZULU
HIGHWAY PROCEED TO JOIN P522,PROCEED TO MADAKA RESERVE LOADING AND OFF LOADING ALONG THE ROAD, PROCEED TO NDINDE RESERVE
LOADING AND OFF LOADING ALONG THE ROAD, PROCEED TO MAME RESERVE, LOADING AND OFF LOADING ALONG THE ROAD PROCEED WITH
P52/R66 AND TURN LEFT WITH P487 TO KWACEZA PROCEED TO PHANGODE RESERVE LOADING AND OFF LOADIND ALONG THE ROAD, PROCEED
TO EZIMFABENI RESERVE LOADING AND OFF LOADING ALONG THE ROAD, PROCEED ROAD, PROCEED TO DAMBA RESERVE LOADING AND OFF LOADING ALONG THE ROAD, PROCEED TO MILONGA RESERVE LOADING AND OFF LOADING AND HOSPITAL AND TURN BACK TO CEZA HOSPITAL, PROCEED TO MPHONGOZINI SCHOOL LOADING AND OFF LOADING ALONG THE ROAD AND BACK TO ULUNDI PLAZA TAXI RANK USING THE SAME ROUTE.

12.19

KZPRERC2797912 - ULUNDI TO ISITETEMUN IDLEBE (LOCAL)
FROM ULUNDI-TAXI RANK AND TURN RIGHT TO JOIN PRINCESS MAGOGO STREET AND TURN RIGHT TO JOIN KING DINIZULU HIGHWAY AND TURN
LEFT TO JOIN P244 AND PROCEED PASS NKONJENI AREA, AND PROCEED TO MHLAHLANE RESERVE AND TURN RIGHT TO JOIN P704 PROCEED TO
KWAMAHLEZA RESERVE AND TURN RIGHT TO JOIN 2292, PROCEED TO GOQO RESERVE, PROCEED TO KWANGENETSHENI RESERVE AND TURN BACK
TO JOIN P704, PROCEED AND PASS IDLEBE STORE AND TURN RIGHT TO D1718, PASS IDLEBE SCHOOL AND TURN RIGHT WITH 2293 PROCEED TO
OGODWENI RESERVE PROCEED TO D1718 AND TURN RIGHT WITH P704 PASS MWELASE PRIMARY SCHOOL PROCEED TO MLOVU RESERVE AND
TURN BACK WITH P704 AND TURN RIGHT WITH D1719 TO ISITETEMU RESERVE LOADING AND OFF LOADING ALONG THE ROAD AND TURN BACK TO
ULUNDI -PLAZA TAXI RANK USING THE SAME ROUTE.

12.20 KZPRERC2797961 - ULUNDI TO OSUTHU (LOCAL)

TO FROM ULUNDI PLAZA TAXI RANK TURN RIGHT TO JOIN PRINCESS MAGOGO STREET AND TURN RIGHT TO JOIN KING DINIZULU HIGHWAY PROCEED TO P522 PASS NDINDE RESERVE PROCEED PASS KWAMAME TURN LEFT WITH D1820 TO OSUTU RESERVE LOADING AND OFF LOADING ALONG THE ROAD PROCEED PASS SONKESHANA PRIMARY SCHOOL LOADING AND OFF LOADING ALONG THE ROAD ,PROCEED AND PASS OSUTHU SCHOOL LOADING AND OFF LOADING ALONG THE ROAD PROCEED AND PASS QUEEN KAMSWELI SCHOOL LOADING AND OFF LOADING ALONG THE ROAD AND PROCEED TO OSUTHU TAXI RANK LOADING AND OFF LOADING ALONG THE ROAD AND TURN BACK TO ULUNDI PLAZA TAXI RANK USING THE SAME ROUTE

12.21

KZPRERC2798010 - ULUNDI TO ESIGODIPHOLA (LOCAL)
FROM ULUNDI PLAZA TAXI RANK AND TURN RIGHT TO JOIN PRINCESS MAGOGO STREET AND TURN LEFT TO JOIN KING DINIZULU HIGHWAY AND
TURN RIGHT TO JOIN R34 LOADING AND OFF LOADING ALONG THE ROAD PROCEED AND PASS MAKHOSINI RESERVE AND TURN RIGHT TO
LANDULWAZI PRIMARY SCHOOL AND PROCEED TO ESIGODIPHOLA RESERVE LOADING AND OFF LOADING ALONG THE ROAD, PROCEED AND PASS
LANDULWAZI PRIMARY SCHOOL LOADING AND OFF LOADING ALONG THE ROAD AND TURN BACK TO ULUNDI PLAZA TAXI RANK USING THE SAME ROUTE DETAILED

KZPRERC2798059 - ULUNDI TO DENNY DALTON (LOCAL) FROM ULUNDI PLAZA TAXI RANK AND TURN RIGHT TO JOIN PRINCESS MAGOGO STREET AND TURN LEFT TO JOIN KING DINIZULU HIGHWAY PROCEED TO ULUNDI 19 WITH P52 AND TURN HIGHT TO JOIN PHINCESS MAGGIGS STREET AND TURN LEFT TO JOIN KING DINIZULU HIGHWAY
PROCEED TO ULUNDI 19 WITH P52 AND TURN RIGHT TO JOIN R34, PROCEED TO EMAKHOSINI RESERVE LOADING AND OFF LOADING ALLONG THE
PROCEED AND CROSS MAPHOMA BRIDGE PASS MPOFAZANA CRÈCHE PROCEED TO P47 AND TURN RIGHT TO DENNY DALTON PASS MDUMEZWENI
STORE LOADING AND OFF LOADING ALONG THE ROAD PROCEED AND TURN RIGHT WITH PASS BUHLEBELANGA SCHOOL LOADING AND OFF
LOADING ALONG THE ROAD AND TURN LEFT PASS MPUNGAMHLOPHE POLICE STATION LOADING AND OFF LOADING ALONG THE ROAD PASS
PENTECOSTAL CHURCH LOADING AND OFF LOADING ALONG THE ROAD PROCEED WITH D 3142 LOADING AND OFF LOADING ALONG THE ROAD AND TURN LEFT WITH D 3144 PROCEED TO EZIBOMVU RESERVE AND TURN BACK TO ULUNDI-PLAZA TAXI RANK USING THE SAME ROUTE

12.23

KZPRERC2798108 - ULUNDI TO BABANANGO (LOCAL DISTANCE)
FROM ULUNDI – PLAZA TAXI RANK AND TURN RIGHT TO JOIN PRINCESS MAGOGO STREET AND TURN LEFT TO JOIN KING DINIZULU HIGHWAY, AND
PROCEED TO ULUNDI 19 WITH R 66 TO JOIN R34 PASS EMAKHOSINI RESERVE AND TURN LEFT TO BABANANGO RESERVE WITH P432 LOADING AND
OFF LOADING ALONG THE ROAD PROCEED WITH P432 TO BABANAGO PASS KONINGSDAL FARM PROCEED AND CROSS MPEMBENI BRIDGE
PROCEED TO P250,LOADING AND OFF LOADING ALONG THE ROAD TURN RIGHT TO JOIN P48 PROCEED TO BABANANGO LOADING AND OFF LOADING ALONG THE ROAD, PASS BABANANGO VILLAGE PROCEED TO BABANANGO TAXI RANK AND TURN BACK TO ULUNDI -PLAZA TAXI RANK USING THE

KZPRERC2798157 - ULUNDI VIA KWACEZA TO VRYHEID (LONG DISTANCE) 12.24

FROM ULUNDI-PLAZA TAXI RANK TURN RIGHT TO JOIN PRINCESS MAGOGO STREET AND TURN RIGHT TO JOIN KING DINIZULU HIGHWAY PROCEED TO JOIN P522, PROCEED TO MADAKA RESERVE LOADING AND OFF LOADING ALONG THE ROAD, PROCEED TO NDINDE RESERVE LOADING AND OFF LOADING ALONG THE ROAD, PROCEED TO MAME RESERVE, LOADING AND OFF LOADING ALONG THE ROAD PROCEED WITH P522\ R66 AND TURN LOADING ALONG THE HOAD, PROCEED TO MAME RESERVE, LOADING AND OFF LOADING ALONG THE HOAD PROCEED WITH P522/1466 AND TURN LEFT TO KWA-CEZA PROCEED TO PHANGODE RESERVE, LOADING AND OFF LOADING ALONG THE ROAD, PROCEED TO EZIMFABENI RESERVE, LOADING AND OFF LOADING ALONG THE ROAD, PROCEED TO DAMBA RESERVE LOADING ALONG THE ROAD, PROCEED TO DAMBA RESERVE LOADING AND OFF LOADING ALONG THE ROAD, PROCEED TO NHLONGA RESERVE LOADING AND OFF LOADING ALONG THE ROAD, PROCEED TO KWA-BRUSH RESERVE LOADING AND OFF LOADING AND TURN BACK TO KWADUVELA USING THE SAME ROUTE.

12.25



GAZETTE LGKZNG33-2022-NOV

12.	.26	KZPRERC2798304 - ULUNDI TO DUNDEE (LONG DISTANCE) FROM ULUNDI TAXI RANK TURN RIGHT TO JOIN PRINCESS MAGOGO AND TURN LEFT TO JOIN KING DINIZULU HIGHWAY JOIN R66, PROCEED TO ULUNDI19 AND TURN RIGHT TO JOIN R34 PROCEED AND TURN LEFT TO JOIN R33, TURN LEFT AND PROCEED WITH R33 TO DUNDEE AND TURN RIGHT TAXI RANK. OFFLOAD AND LOAD PASSENGERS BACK TO ULUNDI USING THE SAME ROUTE.	
12.	.27	KZPRERC2798353 - ULUNDI TO NEWCASTLE (LONG DISTANCE) FROM ULUNDI PLAZA TAXI RANK TURN RIGHT TO JOIN PRINCESS MAGOGO TURN LEFT TO JOIN KING DINUZULU HIGHWAY JOIN R66 TURN RIGHT TO JOIN R34 PROCEED AND TURN LEFT TO JOIN R 33 AND TURN LEFT PROCEED AND TURN RIGHT AT BLOOD RIVER INTERSECTION, PROCEED TURN LEFT TO JOIN P483 TURN LEFT TO JOIN N11 TURN RIGHT TO JOIN ALLEN STREET JOIN MURCHISON STREET AND TURN TO NEWCASTLE TAXI RANK USING VOORTREKKER STREET DROP PASSENGERS, PICK UP PASSENGERS AND RETURN TO ULUNDI USING THE SAME ROUTE.	
12.	.28	KZPRERC2798402 - ULUNDI TO LADYSMITH (LONG DISTANCE) FROM ULUNDI TAXI RANK TURN RIGHT TO JOIN PRINCESS MAGOGO STREET, TURN LEFT TO JOIN KING DINUZULU HIGHWAY, PROCEED TO ULUNDI 19 TURN RIGHT TO JOIN R34, PROCEED TO R33, PROCEED TO DUNDEE PROCEED TO R602, PROCEED TO N11 BECOMING NEWCASTLE ROAD, PROCEED TO LADYSMITH TAXI RANK ON QUEEN STREET OFF LOADING AND LOADING AND BACK TO ULUNDI USING THE SAME ROUTE.	
12.	.29	KZPRERC2798206 - ULUNDI VIA KWADUVELA TO JOHANNESBURG (LONG DISTANCE) FROM ULUNDI TAXI RANK TURN RIGHT TO JOIN PRINCESS MAGOGO STREET AND TURN RIGHT TO JOIN KING DINIZULU HIGHWAY AND TURN LEFT TO JOIN P522 PROCEED TO MADAKA RESERVE, PROCEED TO MAME RESERVE, PROCEED WITH P522/R66 AND TURN LEFT TO P487 TO KWACEZA PROCEED TO PHANGODE RESERVE, PROCEED TO EZIMFABENI RESERVE, PROCEED TO DLABANE RESERVE PROCEED, TO DAMBA RESERVE PROCEED TO NHLONGA RESERVE, PROCEED TO KWABRUSH RESERVE, TURN WITH D1722 TO RESERVE, PROCEED TO KWADUVELA RESERVE PROCEED TO THULASIZWE/CEZA HOSPITAL, PROCEED TO MHONGOZINI SCHOOL PROCEED TO WADUVELA LOADING PROCEED TO P487, TURN RIGHT TO JOIN R34, AND TURN RIGHT TOWARDS VRYHEID, AND TURN LEFT TO JOIN R33 TURN RIGHT PROCEED TO JOIN N11 PROCEED TO VOLKRUST PROCEED TO R23, PROCEED TO N3, PROCEED TO M2 PROCEED TO JOIN RISSIK STREET PROCEED TO PARK CITY RANK, LOADING AND OFF LOADING ALONG THE ROAD AND TURN BACK TO ULUNDI USING THE SAME ROUTE.	



LGKZNG33-2022-NOV

1)	Application Number: APP0142987	2)	Gazette Number: LGKZNG33-2022-NOV
3)	Applicant: SB KHANYILE ID NO. 6903155978082 Association: MAHLABATHINI-ULUNDI TRANS. ASSOCIATION	4)	Applicant Address: P.O. BOX 84 MAHLABATHINI
5)	Existing Licence Holder: NOT APPLICABLE ID NO. NOT APPLICABLE	6)	3865 Existing Licence Holder Address: NOT APPLICABLE
7)	Type of application: ADD AUTHORISATIONS/ROUTES	8)	Operating Licence Number: LGKZN0803001136
9)	Vehicle Type: MINIBUS	10)	1 X 15 (SEATED) + 0 (STANDING)
11)	Region: ZULULAND		
12.1	KZPRERC2797030 - ULUNDI TO MABEDLANA (LOCAL) FROM ULUNDI PLAZA TAXI RANK TURN RIGHT TO JOIN PRINCESS MAGOGO GUMEDE STREET WHICH BECOMES UMKHULUTSHANE STREET AND TURN T LOADING AND OFFLOADING ALONG THE ROAD, TURN RIGHT ON THE RESEF OFFLOADING ALONG THE ROAD AND TURN BACK TO ULUNDI PLAZA TAXI RA	TO JOIN RVOIR TA	P734 ROAD TO NDLOVANE HIGH SCHOOL ROAD.GO STRAIGHT, ANKS TOWARDS MHLAHLANE RESERVE LOADING AND
12.2	KZPRERC2797079 - ULUNDI TO MKHAZANA (LOCAL) FROM ULUNDI PLAZA TAXI RANK TURN RIGHT TO JOIN PRINCESS MAGOGO LOADING ALONG THE ROAD STRAIGHT AND PASS MAQHINGA HIGH SCHOOL BACK TOWARDS WHITE UMFOLOZI BRIDGE TOWARDS KWAMJIBHA RESERV ROUTE.	TURN F	RIGHT TOWARDS GODLUMKHONTO PRIMARY SCHOOL AND TURN
12.3	KZPRERC2797128 - ULUNDI TO UNIT A (LOCAL) FROM ULUNDI PLAZA TAXI RANK TURN RIGHT TO JOIN PRINCESS MAGOGO MNYAMANA ROAD TURN LEFT TO JOIN MFOLOZI STREET AND TURN BACK T		
12.4	KZPRERC2797177 - ULUNDI TO UNIT C & D (LOCAL) FROM ULUNDI PLAZA TAXI RANK TURN RIGHT TO JOIN PRINCESS MAGOGO PASS UNIT C LOADING AND OFF LOADING ALONG THE ROAD PASS, PRINCE SECTION D AND TURN LEFT TO JOIN DR. DENNIS MADIDE STREET PROCEEL THE ROAD TURN RIGHT TO JON F.T MDLALOSE STREET LOADING AND OFF USING THE SAME ROUTE.	DABULA DING TO	MANZI SCHOOL TURN RIGHT TO JOIN KING SHAKA STREET TO EMTHONJANENI STREET LOADING AND OFF LOADING ALONG
12.5	KZPRERC2797226 - ULUNDI TO MASHONA (LOCAL) FROM ULUNDI PLAZA TAXI RANK TURN RIGHT TO JOIN PRINCESS MAGOGO LOADING ALONG THE ROAD, PASS MAHLABATHINI PRIMARY SCHOOL TURN PROCEED TO ST. FRANCIS HOSPITAL AND TURN BACK TO ULUNDI PLAZA TA	RIGHT 1	O JOIN P702 LOADING AND OFF LOADING ALONG THE ROAD
12.6	KZPRERC2797275 - ULUNDI TO NKONJENI (LOCAL) FROM ULUNDI PLAZA TAXI RANK TURN RIGHT TO JOIN PRINCESS MAGOGO JOIN P244:MAYIWANE-MASHONA JUNCTION TURN RIGHT WITH D1721 TO NK PROCEED TO KWAPHINDANGENE RESERVE LOADING AND OFF LOADING AL LOADING ALONG THE ROAD, PROCEED WITH D1717 TO VEZUNYAWO AND I RANK USING THE SAME ROUTE.	ONJENI ONG TH	HOSPITAL LOADING AND OFF LOADING ALONG THE ROAD IE ROAD, PROCEED TO KWANGILAZI STORE LOADING AND OFF
12.7	KZPRERC2797324 - ULUNDI TO NHLAZATSHE (LOCAL) FROM ULUNDI PLAZA TAXI RANK TURN RIGHT TO JOIN PRINCESS MAGOGO LEFT WITH P244 PROCEED TO MHLAHLANE RESERVE LOADING AND OFF LO NHLAZATSHE RESERVE LOADING AND OFF LOADING ALONG THE ROAD AND	ADING A	ALONG THE ROAD, PASS THWASANE HIGH SCHOOL PROCEED TO
12.8	KZPRERC2797373 - ULUNDI TO XOLO \ LOMO (LOCAL) FROM ULUNDI PLAZA TAXI RANK TURN RIGHT TO JOIN PRINCESS MAGOGO RIGHT TO JOIN P702 PROCEED AND PASS MASHONA, PASS ST FRANSIS, PA ROAD AND PROCEED TO XOLO LOADING AND OFF LOADING ALONG THE RO ALONG THE ROAD AND TURN LEFT TO XASANA RESERVE LOADING AND OF LOMO RESERVE LOADING AND OFF LOADING ALONG THE ROAD, PROCEED PROCEED WITH P702 AND PASS LOMO CLINIC LOADING AND OFF LOADING WITHP702 LOADING AND OFF LOADING ALONG THE ROAD AND TURN BACK	SS KWA DAD PRO F LOADII TO ISIPI ALONG	VUTHELA RESERVE, LOADING AND OFF LOADING ALONG THE OCEED TO ISPHIVA RESERVELLOMO LOADING AND OFF LOADING NG ALONG THE ROAD.AND TURN BACK TO P702 PROCEED TO HIVA RESERVE LOADING AND OFF LOADING ALONG THE ROAD ITHE ROAD AND PASS MTHUNZIWOXOLO SCHOOL PROCEED
12.9	KZPRERC2797422 - ULUNDI TO NTANDAKUWELA (LOCAL). FROM ULUNDI PLAZA TAXI RANK TURN RIGHT TO JOIN PRINCESS MAGOGO RIGHT TO JOIN P702 AND PROCEED TO NTANDAKUWELA RESERVE LOADINI RESERVE LOADING AND OFF LOADING ALONG THE ROAD, PROCEED TO SA ALONG THE ROAD AND TURN BACK TO ULUNDI –PLAZA TAXI RANK USING TI	g and o Ngoyan	FF LOADING ALONG THE ROAD, PROCEED TO MANEKWANE IE RESERVE LOADING AND OFF LOADING AND OFF LOADING
12.10	KZPRERC2797471 - ULUNDI TO WELA (LOCAL) FROM ULUNDI-PLAZA TAXI RANK TURN RIGHT TO JOIN PRINCESS MAGOOGI WITH P702 AND TURN RIGHT TO WELA RESERVE LOADING AND OFF LOADIN WITH SAME ROUTE TO ULUNDI-PLAZA TAXI RANK.		
12.11	KZPRERC2797520 - ULUNDI TO ZONDELA (LOCAL) FROM ULUNDI – PLAZA TAXI RANK TURN LEFT TO JOIN PRINCESS MAGOGO JOIN KING MPANDE STREET, PASS KING MAGEBA PUBLIC SCHOOL AND BAC		
12.12	KZPRERC2797569 - ULUNDI TO THOKOZA (LOCAL) FROM ULUNDI – PLAZA TAXI RANK TURN RIGHT TO JOIN PRINCESS MAGOGI KING CETSHWAYO HIGHWAYP700 TURN RIGHT TOWARDS THENGISANGAYI LOADING ALONG THE ROAD PROCEED TO THOKOZA RESERVE AND RETURI	E PRIMA	RY SCHOOL AND PASS THOKOZA STORE LOADING AND OFF
12.13	KZPRERC2797618 - ULUNDI TO EZIHLABENI (LOCAL) FROM ULUNDI-PLAZA TAXI RANK TURN RIGHT TO JOIN PRINCESS MAGOGO JOIN KING CETSHWAYO\P700 PASS ONDINI MUSEUM TURN LEFT TO NDAYIN ULUNDI PLAZA TAXI RANK WITH SAME ROUTE.		



LGKZNG33-2022-NOV

REGION: ALL

12.14

KZPRERC2797667 - ULUNDI TO NHLUNGWANE (LOCAL)
FROM ULUNDI - PLAZA TAXI RANK TURN RIGHT TO JOIN PRINCESS MAGOGO AND TURN LEFT TO JOIN KING CETSHWAYO HIGHWAY \P700 PASS
NQUNQE PRIMARY SCHOOL, PASS MLABA TRIBAL AUTHORITY SCHOOL, TURN LEFT TO NTILINGWE RESERVE LOADING AND OFF LOADING ALONG
THE ROAD AND TURN BACK TO P700 TURN LEFT TO KWATHUTHU, PROCEED TO NKONJANE LOADING AND OFF LOADING ALONG THE ROAD, AND
TURN BACK TO P700, TURN LEFT TO NTABANKULU RESERVE LOADING AND OFF LOADING ALONG THE ROAD. TURN BACK TO P700 PROCEED TO
DINDI RESERVE WITH P700 LOADING AND OFF LOADING ALONG THE ROAD, TURN RIGHT WITH D1702 TO NJOMELWANE RESERVE LOADING AND OFF
LOADING ALONG THE ROAD AND TURN BACK TO P700 PROCEED AND PASS NHLUNGWANE HIGH SCHOOL TURN LEFT TO ZILULWANE RESERVE
LOADING ALONG THE ROAD AND BACK TO P700 PROCEED AND TURN RIGHT WITH D1733 TO NOULWANE RESERVE LOADING AND OFF
LOADING ALONG THE ROAD AND BACK TO P700 PROCEED AND TURN LEFT WITH HLUSHWANA PRIMARY SCHOOL TO BHEKIMBAZO RESERVE AND
BACK TO ULUNDI-PLAZA TAXI RANK USING THE SAME ROUTE. BACK TO ULUNDI-PLAZA TAXI RANK USING THE SAME ROUTE

12.15 KZPRERC2797716 - ULUNDI TO OKHUKHO (LOCAL)

FROM ULUNDI PLAZA TAXI RANK TURN RIGHT TO JOIN PRINCESS MAGOGO STREET, AND TURN LEFT TO JOIN KING DINIZULU HIGHWAY AND TURN LEFT TO KING CETSHWAYO\P700 PASS MGABABA RESERVE LOADING AND OFF LOADING ALONG THE ROAD PROCEED TO OKHUKHO MINE AND TURN BACK TO ULUNDI PLAZA TAXI RANK USING THE SAME ROUTE.

12.16

KZPRERC2797765 - ULUNDI TO DUMANENI (LOCAL) FROM ULUNDI PLAZA TAXI RANK TURN RIGHT TO JOIN PRINCESS MAGOGO STREET AND TURN LEFT TO KING CETSHWAYO\P700 AND TURN RIGHT TO DUMANENI RESERVE LOADING AND OFF LOADING ALONG THE ROAD PASS TSHENILOLWAZI SCHOOL PROCEED TO DUMANENI AND PASS KWAMAYISE STORE AND PROCEED TO EKUJULENI SCHOOL AND TURN BACK TO ULUNDI-PLAZA TAXI RANK USING THE SAME ROUTE

12.17 KZPRERC2797814 - ULUNDI TO HLOPHEKHULU (LOCAL)

FROM ULUNDI-PLAZA TAXI RANK TURN RIGHT TO PRINCESS MAGOGO STREET AND TURN LEFT TO KING DINIZULU HIGHWAY AND TURN LEFT TO KING CETSHWAYO AND TURN LEFT WITH D1700 PROCEED TO HLOPHEKHULU TURN RIGHT TO D1715 PASS KWAGIJIMA STORE AND TURN BACK AND TURN BACK AND TURN BACK AT HLOPHEKHULU RESERVE AND TURN BACK TO ULUNDI-PLAZA TAXI RANK USING THE SAME ROUTE.

12.18

KZPRERC2797863 - ULUNDI TO KWACEZA (LOCAL)
FROM ULUNDI PLAZA TAXI RANK ASSOCIATION TURN RIGHT TO JOIN PRINCESS MAGOGO STREET AND TURN RIGHT TO JOIN KING DINUZULU
HIGHWAY PROCEED TO JOIN P522,PROCEED TO MADAKA RESERVE LOADING AND OFF LOADING ALONG THE ROAD, PROCEED TO NDINDE RESERVE
LOADING AND OFF LOADING ALONG THE ROAD, PROCEED TO MAME RESERVE, LOADING AND OFF LOADING ALONG THE ROAD PROCEED WITH
P52/R66 AND TURN LEFT WITH P487 TO KWACEZA PROCEED TO PHANGODE RESERVE LOADING AND OFF LOADIND ALONG THE ROAD, PROCEED
TO EZIMFABENI RESERVE LOADING AND OFF LOADING ALONG THE ROAD, PROCEED ROAD, PROCEED TO DAMBA RESERVE LOADING AND OFF LOADING ALONG THE ROAD, PROCEED TO MILONGA RESERVE LOADING AND OFF LOADING AND HOSPITAL AND TURN BACK TO CEZA HOSPITAL, PROCEED TO MPHONGOZINI SCHOOL LOADING AND OFF LOADING ALONG THE ROAD AND BACK TO ULUNDI PLAZA TAXI RANK USING THE SAME ROUTE.

12.19

KZPRERC2797912 - ULUNDI TO ISITETEMUN IDLEBE (LOCAL)
FROM ULUNDI-TAXI RANK AND TURN RIGHT TO JOIN PRINCESS MAGOGO STREET AND TURN RIGHT TO JOIN KING DINIZULU HIGHWAY AND TURN
LEFT TO JOIN P244 AND PROCEED PASS NKONJENI AREA, AND PROCEED TO MHLAHLANE RESERVE AND TURN RIGHT TO JOIN P704 PROCEED TO
KWAMAHLEZA RESERVE AND TURN RIGHT TO JOIN 2292, PROCEED TO GOQO RESERVE, PROCEED TO KWANGENETSHENI RESERVE AND TURN BACK
TO JOIN P704, PROCEED AND PASS IDLEBE STORE AND TURN RIGHT TO D1718, PASS IDLEBE SCHOOL AND TURN RIGHT WITH 2293 PROCEED TO
OGODWENI RESERVE PROCEED TO D1718 AND TURN RIGHT WITH P704 PASS MWELASE PRIMARY SCHOOL PROCEED TO MLOVU RESERVE AND
TURN BACK WITH P704 AND TURN RIGHT WITH D1719 TO ISITETEMU RESERVE LOADING AND OFF LOADING ALONG THE ROAD AND TURN BACK TO
ULUNDI -PLAZA TAXI RANK USING THE SAME ROUTE.

12.20 KZPRERC2797961 - ULUNDI TO OSUTHU (LOCAL)

TO FROM ULUNDI PLAZA TAXI RANK TURN RIGHT TO JOIN PRINCESS MAGOGO STREET AND TURN RIGHT TO JOIN KING DINIZULU HIGHWAY PROCEED TO P522 PASS NDINDE RESERVE PROCEED PASS KWAMAME TURN LEFT WITH D1820 TO OSUTU RESERVE LOADING AND OFF LOADING ALONG THE ROAD PROCEED PASS SONKESHANA PRIMARY SCHOOL LOADING AND OFF LOADING ALONG THE ROAD ,PROCEED AND PASS OSUTHU SCHOOL LOADING AND OFF LOADING ALONG THE ROAD PROCEED AND PASS QUEEN KAMSWELI SCHOOL LOADING AND OFF LOADING ALONG THE ROAD AND PROCEED TO OSUTHU TAXI RANK LOADING AND OFF LOADING ALONG THE ROAD AND TURN BACK TO ULUNDI PLAZA TAXI RANK USING THE SAME ROUTE

12.21

KZPRERC2798010 - ULUNDI TO ESIGODIPHOLA (LOCAL)
FROM ULUNDI PLAZA TAXI RANK AND TURN RIGHT TO JOIN PRINCESS MAGOGO STREET AND TURN LEFT TO JOIN KING DINIZULU HIGHWAY AND
TURN RIGHT TO JOIN R34 LOADING AND OFF LOADING ALONG THE ROAD PROCEED AND PASS MAKHOSINI RESERVE AND TURN RIGHT TO
LANDULWAZI PRIMARY SCHOOL AND PROCEED TO ESIGODIPHOLA RESERVE LOADING AND OFF LOADING ALONG THE ROAD, PROCEED AND PASS
LANDULWAZI PRIMARY SCHOOL LOADING AND OFF LOADING ALONG THE ROAD AND TURN BACK TO ULUNDI PLAZA TAXI RANK USING THE SAME ROUTE DETAILED

KZPRERC2798059 - ULUNDI TO DENNY DALTON (LOCAL) FROM ULUNDI PLAZA TAXI RANK AND TURN RIGHT TO JOIN PRINCESS MAGOGO STREET AND TURN LEFT TO JOIN KING DINIZULU HIGHWAY PROCEED TO ULUNDI 19 WITH P52 AND TURN HIGHT TO JOIN PHINCESS MAGGIGS STREET AND TURN LEFT TO JOIN KING DINIZULU HIGHWAY
PROCEED TO ULUNDI 19 WITH P52 AND TURN RIGHT TO JOIN R34, PROCEED TO EMAKHOSINI RESERVE LOADING AND OFF LOADING ALLONG THE
PROCEED AND CROSS MAPHOMA BRIDGE PASS MPOFAZANA CRÈCHE PROCEED TO P47 AND TURN RIGHT TO DENNY DALTON PASS MDUMEZWENI
STORE LOADING AND OFF LOADING ALONG THE ROAD PROCEED AND TURN RIGHT WITH PASS BUHLEBELANGA SCHOOL LOADING AND OFF
LOADING ALONG THE ROAD AND TURN LEFT PASS MPUNGAMHLOPHE POLICE STATION LOADING AND OFF LOADING ALONG THE ROAD PASS
PENTECOSTAL CHURCH LOADING AND OFF LOADING ALONG THE ROAD PROCEED WITH D 3142 LOADING AND OFF LOADING ALONG THE ROAD AND TURN LEFT WITH D 3144 PROCEED TO EZIBOMVU RESERVE AND TURN BACK TO ULUNDI-PLAZA TAXI RANK USING THE SAME ROUTE

12.23

KZPRERC2798108 - ULUNDI TO BABANANGO (LOCAL DISTANCE)
FROM ULUNDI – PLAZA TAXI RANK AND TURN RIGHT TO JOIN PRINCESS MAGOGO STREET AND TURN LEFT TO JOIN KING DINIZULU HIGHWAY, AND
PROCEED TO ULUNDI 19 WITH R 66 TO JOIN R34 PASS EMAKHOSINI RESERVE AND TURN LEFT TO BABANANGO RESERVE WITH P432 LOADING AND
OFF LOADING ALONG THE ROAD PROCEED WITH P432 TO BABANAGO PASS KONINGSDAL FARM PROCEED AND CROSS MPEMBENI BRIDGE
PROCEED TO P250,LOADING AND OFF LOADING ALONG THE ROAD TURN RIGHT TO JOIN P48 PROCEED TO BABANANGO LOADING AND OFF LOADING ALONG THE ROAD, PASS BABANANGO VILLAGE PROCEED TO BABANANGO TAXI RANK AND TURN BACK TO ULUNDI -PLAZA TAXI RANK USING THE

KZPRERC2798157 - ULUNDI VIA KWACEZA TO VRYHEID (LONG DISTANCE) 12.24

FROM ULUNDI-PLAZA TAXI RANK TURN RIGHT TO JOIN PRINCESS MAGOGO STREET AND TURN RIGHT TO JOIN KING DINIZULU HIGHWAY PROCEED TO JOIN P522, PROCEED TO MADAKA RESERVE LOADING AND OFF LOADING ALONG THE ROAD, PROCEED TO NDINDE RESERVE LOADING AND OFF LOADING ALONG THE ROAD, PROCEED TO MAME RESERVE, LOADING AND OFF LOADING ALONG THE ROAD PROCEED WITH P522\ R66 AND TURN LOADING ALONG THE HOAD, PROCEED TO MAME RESERVE, LOADING AND OFF LOADING ALONG THE HOAD PROCEED WITH PS221 466 AND TURN LEFT TO KWA-CEZA PROCEED TO PHANGODE RESERVE, LOADING AND OFF LOADING ALONG THE ROAD, PROCEED TO EZIMFABENI RESERVE, LOADING AND OFF LOADING ALONG THE ROAD, PROCEED TO DAMBA RESERVE LOADING ALONG THE ROAD, PROCEED TO DAMBA RESERVE LOADING AND OFF LOADING ALONG THE ROAD, PROCEED TO NHLONGA RESERVE LOADING AND OFF LOADING ALONG THE ROAD, PROCEED TO KWA-BRUSH RESERVE LOADING AND OFF LOADING AND TURN BACK TO KWADUVELA USING THE SAME ROUTE.

12.25



LGKZNG33-2022-NOV

	12.26	KZPRERC2798304 - ULUNDI TO DUNDEE (LONG DISTANCE) FROM ULUNDI TAXI RANK TURN RIGHT TO JOIN PRINCESS MAGOGO AND TURN LEFT TO JOIN KING DINIZULU HIGHWAY JOIN R66, PROCEED TO ULUNDII9 AND TURN RIGHT TO JOIN R34 PROCEED AND TURN LEFT TO JOIN R33, TURN LEFT AND PROCEED WITH R33 TO DUNDEE AND TURN RIGHT TAXI RANK. OFFLOAD AND LOAD PASSENGERS BACK TO ULUNDI USING THE SAME ROUTE.
	12.27	KZPRERC2798353 - ULUNDI TO NEWCASTLE (LONG DISTANCE) FROM ULUNDI PLAZA TAXI RANK TURN RIGHT TO JOIN PRINCESS MAGOGO TURN LEFT TO JOIN KING DINUZULU HIGHWAY JOIN R66 TURN RIGHT TO JOIN R34 PROCEED AND TURN LEFT TO JOIN R 33 AND TURN LEFT PROCEED AND TURN RIGHT AT BLOOD RIVER INTERSECTION, PROCEED TURN LEFT TO JOIN P483 TURN LEFT TO JOIN N11 TURN RIGHT TO JOIN ALLEN STREET JOIN MURCHISON STREET AND TURN TO NEWCASTLE TAXI RANK USING VOORTREKKER STREET DROP PASSENGERS, PICK UP PASSENGERS AND RETURN TO ULUNDI USING THE SAME ROUTE.
	12.28	KZPRERC2798402 - ULUNDI TO LADYSMITH (LONG DISTANCE) FROM ULUNDI TAXI RANK TURR RIGHT TO JOIN PRINCESS MAGOGO STREET, TURN LEFT TO JOIN KING DINUZULU HIGHWAY, PROCEED TO ULUNDI 19 TURN RIGHT TO JOIN R34, PROCEED TO R33, PROCEED TO DUNDEE PROCEED TO R602, PROCEED TO N11 BECOMING NEWCASTLE ROAD, PROCEED TO LADYSMITH TAXI RANK ON QUEEN STREET OFF LOADING AND LOADING AND BACK TO ULUNDI USING THE SAME ROUTE.
•	12.29	KZPRERC2798206 - ULUNDI VIA KWADUVELA TO JOHANNESBURG (LONG DISTANCE) FROM ULUNDI TAXI RANK TURN RIGHT TO JOIN PRINCESS MAGGGO STREET AND TURN RIGHT TO JOIN KING DINIZULU HIGHWAY AND TURN LEFT TO JOIN PS22 PROCEED TO MADAKA RESERVE, PROCEED TO MAME RESERVE, PROCEED WITH PS22/R66 AND TURN LEFT TO P487 TO KWACEZA PROCEED TO PHANGODE RESERVE, PROCEED TO EZIMFABENI RESERVE, PROCEED TO DLABANE RESERVE PROCEED, TO DAMBA RESERVE PROCEED TO NHLONGA RESERVE, PROCEED TO KWABRUSH RESERVE, TURN WITH D1722 TO RESERVE, PROCEED TO KWADUVELA RESERVE PROCEED TO THULASIZWEVCEZA HOSPITAL, PROCEED TO MHONGOZINI SCHOOL PROCEED TO WADUVELA LOADING PROCEED TO P487, TURN RIGHT TO JOIN R34, AND TURN RIGHT TOWARDS VRYHEID, AND TURN LEFT TO JOIN R33 TURN RIGHT PROCEED TO JOIN N11 PROCEED TO VOLKRUST PROCEED TO R23, PROCEED TO N3, PROCEED TO M2 PROCEED TO JOIN RISHIK STREET PROCEED TO PARK CITY RANK, LOADING AND DEFLOADING ALONG THE ROAD AND TURN BACK TO ILLIUND LISING THE SAME ROLLE.



LGKZNG33-2022-NOV

1)	Application Number: APP0142988	2)	Gazette Number: LGKZNG33-2022-NOV
3)	Applicant: SB KHANYILE	4)	Applicant Address:
	ID NO. 6903155978082 Association: MAHLABATHINI-ULUNDI TRANS. ASSOCIATION		P.O. BOX 84 MAHLABATHINI
			3865
5)	Existing Licence Holder: NOT APPLICABLE	6)	Existing Licence Holder Address:
,	ID NO. NOT APPLICABLE	٠,	NOT APPLICABLE
7)	Type of application: ADD AUTHORISATIONS/ROUTES	8)	Operating Licence Number: LGKZN0803000064
9)	Vehicle Type: MINIBUS	10)	1 X 14 (SEATED) + 0 (STANDING)
11)	Region: ZULULAND	,	
12.1	KZPRERC2797030 - ULUNDI TO MABEDLANA (LOCAL)		
12.1	FROM ULUNDI PLAZA TAXI RANK TURN RIGHT TO JÓIN PRINCESS MAGOGO		
	GUMEDE STREET WHICH BECOMES UMKHULUTSHANE STREET AND TURN LOADING AND OFFLOADING ALONG THE ROAD, TURN RIGHT ON THE RESE		
	OFFLOADING ALONG THE ROAD AND TURN BACK TO ULUNDI PLAZA TAXI F		
12.2	KZPRERC2797079 - ULUNDI TO MKHAZANA (LOCAL)	CBOSS	VINC DINIZULU STRAIGHT TO MICHAZANE LOADING AND OFF
	FROM ULUNDI PLAZA TAXI RANK TURN RIGHT TO JOIN PRINCESS MAGOGO LOADING ALONG THE ROAD STRAIGHT AND PASS MAQHINGA HIGH SCHOOL		
	BACK TOWARDS WHITE UMFOLOZI BRIDGE TOWARDS KWAMJIBHA RESER ROUTE.		
12.3	KZPRERC2797128 - ULUNDI TO UNIT A (LOCAL)		
	FROM ULUNDI PLAZA TAXI RANK TURN RIGHT TO JOIN PRINCESS MAGOGO MNYAMANA ROAD TURN LEFT TO JOIN MFOLOZI STREET AND TURN BACK		
12.4	KZPRERC2797177 - ULUNDI TO UNIT C & D (LOCAL)	TO OLUN	NUTE LAZA TAKI DAING USING THE SAME MOUTE.
12.4	FROM ULUNDI PLAZA TAXI RANK TURN RIGHT TO JOIN PRINCESS MAGOGO		
	PASS UNIT C LOADING AND OFF LOADING ALONG THE ROAD PASS, PRINCI SECTION D AND TURN LEFT TO JOIN DR. DENNIS MADIDE STREET PROCEE	E DABUL DING TO	AMANZI SCHOOL TURN RIGHT TO JOIN KING SHAKA STREET TO DEMTHONJANENI STREET LOADING AND OFF LOADING ALONG
	THE ROAD TURN RIGHT TO JON F.T MDLALOSE STREET LOADING AND OFF		
10.5	USING THE SAME ROUTE.		
12.5	KZPRERC2797226 - ULUNDI TO MASHONA (LOCAL) FROM ULUNDI PLAZA TAXI RANK TURN RIGHT TO JOIN PRINCESS MAGOGO		
	LOADING ALONG THE ROAD, PASS MAHLABATHINI PRIMARY SCHOOL TURI PROCEED TO ST. FRANCIS HOSPITAL AND TURN BACK TO ULUNDI PLAZA T	N RIGHT	TO JOIN P702 LOADING AND OFF LOADING ALONG THE ROAD
12.6	KZPRERC2797275 - ULUNDI TO NKONJENI (LOCAL)	AXTIAN	COUNTY THE GAME HOUTE.
	FROM ULUNDI PLAZA TAXI RANK TURN RIGHT TO JOIN PRINCESS MAGOGO	STREE	ET AND TURN RIGHT TO JOIN KING DINIZULU AND TURN LEFT TO
	JOIN P244\MAYIWANE-MASHONA JUNCTION TURN RIGHT WITH D1721 TO N PROCEED TO KWAPHINDANGENE RESERVE LOADING AND OFF LOADING A	LONG TH	HE ROAD, PROCEED TO KWANGILAZI STORE LOADING AND OFF
	LOADING ALONG THE ROAD, PROCEED WITH D1717 TO VEZUNYAWO AND RANK USING THE SAME ROUTE.	NOMDIY	'A AND TURN RIGHT WITH P244 BACK TO ULUNDI PLAZA TAXI
12.7	KZPRERC2797324 - ULUNDI TO NHLAZATSHE (LOCAL)		
	FROM ULUNDI PLAZA TAXI RANK TURN RIGHT TO JOÍN PRINCESS MAGOGO	STREE	F AND TURN RIGHT TO JOIN KING DINIZULU STREET AND TURN
	LEFT WITH P244 PROCEED TO MHLAHLANE RESERVE LOADING AND OFF L NHLAZATSHE RESERVE LOADING AND OFF LOADING ALONG THE ROAD AN	ID TURN	BACK TO ULUNDI PLAZA TAXI RANK USING THE SAME ROUTES.
12.8	KZPRERC2797373 - ULUNDI TO XOLO \ LOMO (LOCAL)		
	FROM ULUNDI PLAZA TAXI RANK TURN RIGHT TO JOÍN PRINCESS MAGOGO RIGHT TO JOIN P702 PROCEED AND PASS MASHONA, PASS ST FRANSIS, P.) STREE ASS KWA	T AND TURN RIGHT TO JOIN KING DINIZULU HIGHWAY AND TURN AVUTHELA RESERVE LOADING AND OFF LOADING ALONG THE
	ROAD AND PROCEED TO XOLO LOADING AND OFF LOADING ALONG THE F	ROAD PE	OCEED TO ISPHIVA RESERVE\LOMO LOADING AND OFF LOADING
	ALONG THE ROAD AND TURN LEFT TO XASANA RESERVE LOADING AND OF LOMO RESERVE LOADING AND OFF LOADING ALONG THE ROAD PROCEED		
	PROCEED WITH P702 AND PASS LOMO CLINIC LOADING AND OFF LOADING WITHP702 LOADING AND OFF LOADING ALONG THE ROAD AND TURN BACK	ALONG	THE ROAD AND PASS MTHUNZIWOXOLO SCHOOL PROCEED
12.9	KZPRERC2797422 - ULUNDI TO NTANDAKUWELA (LOCAL).	K TO OLC	INDIFLAZA TAXI RANK USING THE SAME ROUTE.
12.3	FROM ULUNDI PLAZA TAXI RANK TURN RIGHT TO JOIN PRINCESS MAGOGO		
	RIGHT TO JOIN P702 AND PROCEED TO NTANDAKUWELA RESERVE LOADIN RESERVE LOADING AND OFF LOADING ALONG THE ROAD, PROCEED TO SA		
	ALONG THE ROAD AND TURN BACK TO ULUNDI -PLAZA TAXI RANK USING		
12.10	KZPRERC2797471 - ULUNDI TO WELA (LOCAL) FROM ULUNDI-PLAZA TAXI RANK TURN RIGHT TO JOIN PRINCESS MAGOOD	O STRE	FT AND TURN RIGHT TO JOIN KING DINIZULU AND TURN RIGHT
	WITH P702 AND TURN RIGHT TO WELA RESERVE LOADING AND OFF LOADI		
10.11	WITH SAME ROUTE TO ULUNDI-PLAZA TAXI RANK.		
12.11	KZPRERC2797520 - ULUNDI TO ZONDELA (LOCAL) FROM ULUNDI – PLAZA TAXI RANK TURN LEFT TO JOIN PRINCESS MAGOGO	O AND TU	JRN LEFT TO JOIN KING ZWELITHINI ROAD, AND TURN RIGHT TO
	JOIN KING MPANDE STREET, PASS KING MAGEBA PUBLIC SCHOOL AND BA	CK TO U	LUNDI -PLAZA TAXI RANK WITH SAME ROUTE.
12.12	KZPRERC2797569 - ULUNDI TO THOKOZA (LOCAL) FROM ULUNDI – PLAZA TAXI RANK TURN RIGHT TO JOIN PRINCESS MAGOO	30 STRF	ET, AND TURN LEFT TO JOIN KING DINIZULU. TURN LEFT TO JOIN
	KING CETSHWAYO HIGHWAY\P700 TURN RIGHT TOWARDS THENGISANGAY	E PRIMA	ARY SCHOOL AND PASS THOKOZA STORE LOADING AND OFF
12.12	LOADING ALONG THE ROAD PROCEED TO THOKOZA RESERVE AND RETUR	N BACK	WITH SAME HOUTE TO ULUNDI-PLAZA TAXI RANK.
12.13	KZPRERC2797618 - ULUNDI TO EZIHLABENI (LOCAL) FROM ULUNDI-PLAZA TAXI RANK TURN RIGHT TO JOIN PRINCESS MAGOGO	STREE	T AND TURN LEFT TO JOIN KING DINIZULU AND TURN LEFT TO
	JOIN KING CETSHWAYO\P700 PASS ONDINI MUSEUM TURN LEFT TO NDAYI ULUNDI PLAZA TAXI RANK WITH SAME ROUTE.	NI AND E	ACK TO JOIN P700 TOWARDS EZIHLABENI RESERVE AND BACK TO
	OLONDIT LAZA TANI BANK WITH SANE NOUTE.		



LGKZNG33-2022-NOV

REGION: ALL

KZPRERC2797667 - ULUNDI TO NHLUNGWANE (LOCAL)
FROM ULUNDI - PLAZA TAXI RANK TURN RIGHT TO JOIN PRINCESS MAGOGO AND TURN LEFT TO JOIN KING CETSHWAYO HIGHWAY \P700 PASS
NQUNQE PRIMARY SCHOOL, PASS MLABA TRIBAL AUTHORITY SCHOOL, TURN LEFT TO NTILINGWE RESERVE LOADING AND OFF LOADING ALONG
THE ROAD AND TURN BACK TO P700 TURN LEFT TO KWATHUTHU, PROCEED TO NKONJANE LOADING AND OFF LOADING ALONG THE ROAD, AND
TURN BACK TO P700, TURN LEFT TO NTABANKULU RESERVE LOADING AND OFF LOADING ALONG THE ROAD. TURN BACK TO P700 PROCEED TO
DINDI RESERVE WITH P700 LOADING AND OFF LOADING ALONG THE ROAD ,TURN RIGHT WITH D1702 TO NJOMELWANE RESERVE LOADING AND OFF
LOADING ALONG THE ROAD AND TURN BACK TO P700 PROCEED AND PASS NHLUNGWANE HIGH SCHOOL TURN LEFT TO ZILULWANE RESERVE
LOADING ALONG THE ROAD AND BACK TO P700 PROCEED AND TURN RIGHT WITH D1733 TO NOULWANE RESERVE LOADING AND OFF
LOADING ALONG THE ROAD AND BACK TO P700 PROCEED AND TURN LEFT WITH HLUSHWANA PRIMARY SCHOOL TO BHEKIMBAZO RESERVE AND
BACK TO ULUNDI-PLAZA TAXI RANK USING THE SAME ROUTE. 12.14

12.15 KZPRERC2797716 - ULUNDI TO OKHUKHO (LOCAL)

BACK TO ULUNDI-PLAZA TAXI RANK USING THE SAME ROUTE

FROM ULUNDI PLAZA TAXI RANK TURN RIGHT TO JOIN PRINCESS MAGOGO STREET, AND TURN LEFT TO JOIN KING DINIZULU HIGHWAY AND TURN LEFT TO KING CETSHWAYO\P700 PASS MGABABA RESERVE LOADING AND OFF LOADING ALONG THE ROAD PROCEED TO OKHUKHO MINE AND TURN BACK TO ULUNDI PLAZA TAXI RANK USING THE SAME ROUTE.

12.16

KZPRERC2797765 - ULUNDI TO DUMANENI (LOCAL) FROM ULUNDI PLAZA TAXI RANK TURN RIGHT TO JOIN PRINCESS MAGOGO STREET AND TURN LEFT TO KING CETSHWAYO\P700 AND TURN RIGHT TO DUMANENI RESERVE LOADING AND OFF LOADING ALONG THE ROAD PASS TSHENILOLWAZI SCHOOL PROCEED TO DUMANENI AND PASS KWAMAYISE STORE AND PROCEED TO EKUJULENI SCHOOL AND TURN BACK TO ULUNDI-PLAZA TAXI RANK USING THE SAME ROUTE

KZPRERC2797814 - ULUNDI TO HLOPHEKHULU (LOCAL) 12.17

FROM ULUNDI-PLAZA TAXI RANK TURN RIGHT TO PRINCESS MAGOGO STREET AND TURN LEFT TO KING DINIZULU HIGHWAY AND TURN LEFT TO KING CETSHWAYO AND TURN LEFT WITH D1700 PROCEED TO HLOPHEKHULU TURN RIGHT TO D1715 PASS KWAGIJIMA STORE AND TURN BACK AND TURN BACK AND TURN BACK AT HLOPHEKHULU RESERVE AND TURN BACK TO ULUNDI-PLAZA TAXI RANK USING THE SAME ROUTE.

12.18

KZPRERC2797863 - ULUNDI TO KWACEZA (LOCAL)
FROM ULUNDI PLAZA TAXI RANK ASSOCIATION TURN RIGHT TO JOIN PRINCESS MAGOGO STREET AND TURN RIGHT TO JOIN KING DINUZULU
HIGHWAY PROCEED TO JOIN P522,PROCEED TO MADAKA RESERVE LOADING AND OFF LOADING ALONG THE ROAD, PROCEED TO NDINDE RESERVE
LOADING AND OFF LOADING ALONG THE ROAD, PROCEED TO MAME RESERVE, LOADING AND OFF LOADING ALONG THE ROAD PROCEED WITH
P52/R66 AND TURN LEFT WITH P487 TO KWACEZA PROCEED TO PHANGODE RESERVE LOADING AND OFF LOADIND ALONG THE ROAD, PROCEED
TO EZIMFABENI RESERVE LOADING AND OFF LOADING ALONG THE ROAD, PROCEED ROAD, PROCEED TO DAMBA RESERVE LOADING AND OFF LOADING ALONG THE ROAD, PROCEED TO MILONGA RESERVE LOADING AND OFF LOADING AND HOSPITAL AND TURN BACK TO CEZA HOSPITAL, PROCEED TO MPHONGOZINI SCHOOL LOADING AND OFF LOADING ALONG THE ROAD AND BACK TO ULUNDI PLAZA TAXI RANK USING THE SAME ROUTE.

12.19

KZPRERC2797912 - ULUNDI TO ISITETEMUN IDLEBE (LOCAL)
FROM ULUNDI-TAXI RANK AND TURN RIGHT TO JOIN PRINCESS MAGOGO STREET AND TURN RIGHT TO JOIN KING DINIZULU HIGHWAY AND TURN
LEFT TO JOIN P244 AND PROCEED PASS NKONJENI AREA, AND PROCEED TO MHLAHLANE RESERVE AND TURN RIGHT TO JOIN P704 PROCEED TO
KWAMAHLEZA RESERVE AND TURN RIGHT TO JOIN 2292, PROCEED TO GOQO RESERVE, PROCEED TO KWANGENETSHENI RESERVE AND TURN BACK
TO JOIN P704, PROCEED AND PASS IDLEBE STORE AND TURN RIGHT TO D1718, PASS IDLEBE SCHOOL AND TURN RIGHT WITH 2293 PROCEED TO
OGODWENI RESERVE PROCEED TO D1718 AND TURN RIGHT WITH P704 PASS MWELASE PRIMARY SCHOOL PROCEED TO MLOVU RESERVE AND
TURN BACK WITH P704 AND TURN RIGHT WITH D1719 TO ISITETEMU RESERVE LOADING AND OFF LOADING ALONG THE ROAD AND TURN BACK TO
ULUNDI -PLAZA TAXI RANK USING THE SAME ROUTE.

12.20 KZPRERC2797961 - ULUNDI TO OSUTHU (LOCAL)

TO FROM ULUNDI PLAZA TAXI RANK TURN RIGHT TO JOIN PRINCESS MAGOGO STREET AND TURN RIGHT TO JOIN KING DINIZULU HIGHWAY PROCEED TO P522 PASS NDINDE RESERVE PROCEED PASS KWAMAME TURN LEFT WITH D1820 TO OSUTU RESERVE LOADING AND OFF LOADING ALONG THE ROAD PROCEED PASS SONKESHANA PRIMARY SCHOOL LOADING AND OFF LOADING ALONG THE ROAD ,PROCEED AND PASS OSUTHU SCHOOL LOADING AND OFF LOADING ALONG THE ROAD PROCEED AND PASS QUEEN KAMSWELI SCHOOL LOADING AND OFF LOADING ALONG THE ROAD AND PROCEED TO OSUTHU TAXI RANK LOADING AND OFF LOADING ALONG THE ROAD AND TURN BACK TO ULUNDI PLAZA TAXI RANK USING THE SAME ROUTE

12.21

KZPRERC2798010 - ULUNDI TO ESIGODIPHOLA (LOCAL)
FROM ULUNDI PLAZA TAXI RANK AND TURN RIGHT TO JOIN PRINCESS MAGOGO STREET AND TURN LEFT TO JOIN KING DINIZULU HIGHWAY AND
TURN RIGHT TO JOIN R34 LOADING AND OFF LOADING ALONG THE ROAD PROCEED AND PASS MAKHOSINI RESERVE AND TURN RIGHT TO
LANDULWAZI PRIMARY SCHOOL AND PROCEED TO ESIGODIPHOLA RESERVE LOADING AND OFF LOADING ALONG THE ROAD, PROCEED AND PASS
LANDULWAZI PRIMARY SCHOOL LOADING AND OFF LOADING ALONG THE ROAD AND TURN BACK TO ULUNDI PLAZA TAXI RANK USING THE SAME ROUTE DETAILED

KZPRERC2798059 - ULUNDI TO DENNY DALTON (LOCAL) FROM ULUNDI PLAZA TAXI RANK AND TURN RIGHT TO JOIN PRINCESS MAGOGO STREET AND TURN LEFT TO JOIN KING DINIZULU HIGHWAY PROCEED TO ULUNDI 19 WITH P52 AND TURN HIGHT TO JOIN PHINCESS MAGGIGS STREET AND TURN LEFT TO JOIN KING DINIZULU HIGHWAY
PROCEED TO ULUNDI 19 WITH P52 AND TURN RIGHT TO JOIN R34, PROCEED TO EMAKHOSINI RESERVE LOADING AND OFF LOADING ALLONG THE
PROCEED AND CROSS MAPHOMA BRIDGE PASS MPOFAZANA CRÈCHE PROCEED TO P47 AND TURN RIGHT TO DENNY DALTON PASS MDUMEZWENI
STORE LOADING AND OFF LOADING ALONG THE ROAD PROCEED AND TURN RIGHT WITH PASS BUHLEBELANGA SCHOOL LOADING AND OFF
LOADING ALONG THE ROAD AND TURN LEFT PASS MPUNGAMHLOPHE POLICE STATION LOADING AND OFF LOADING ALONG THE ROAD PASS
PENTECOSTAL CHURCH LOADING AND OFF LOADING ALONG THE ROAD PROCEED WITH D 3142 LOADING AND OFF LOADING ALONG THE ROAD AND TURN LEFT WITH D 3144 PROCEED TO EZIBOMVU RESERVE AND TURN BACK TO ULUNDI-PLAZA TAXI RANK USING THE SAME ROUTE

12.23

KZPRERC2798108 - ULUNDI TO BABANANGO (LOCAL DISTANCE)
FROM ULUNDI – PLAZA TAXI RANK AND TURN RIGHT TO JOIN PRINCESS MAGOGO STREET AND TURN LEFT TO JOIN KING DINIZULU HIGHWAY, AND
PROCEED TO ULUNDI 19 WITH R 66 TO JOIN R34 PASS EMAKHOSINI RESERVE AND TURN LEFT TO BABANANGO RESERVE WITH P432 LOADING AND
OFF LOADING ALONG THE ROAD PROCEED WITH P432 TO BABANAGO PASS KONINGSDAL FARM PROCEED AND CROSS MPEMBENI BRIDGE
PROCEED TO P250,LOADING AND OFF LOADING ALONG THE ROAD TURN RIGHT TO JOIN P48 PROCEED TO BABANANGO LOADING AND OFF LOADING ALONG THE ROAD, PASS BABANANGO VILLAGE PROCEED TO BABANANGO TAXI RANK AND TURN BACK TO ULUNDI -PLAZA TAXI RANK USING THE

KZPRERC2798157 - ULUNDI VIA KWACEZA TO VRYHEID (LONG DISTANCE) 12.24

FROM ULUNDI-PLAZA TAXI RANK TURN RIGHT TO JOIN PRINCESS MAGOGO STREET AND TURN RIGHT TO JOIN KING DINIZULU HIGHWAY PROCEED TO JOIN P522, PROCEED TO MADAKA RESERVE LOADING AND OFF LOADING ALONG THE ROAD, PROCEED TO NDINDE RESERVE LOADING AND OFF LOADING ALONG THE ROAD, PROCEED TO MAME RESERVE, LOADING AND OFF LOADING ALONG THE ROAD PROCEED WITH P522\ R66 AND TURN LOADING ALONG THE HOAD, PROCEED TO MAME RESERVE, LOADING AND OFF LOADING ALONG THE HOAD PROCEED WITH PS22/466 AND TURN LEFT TO KWA-CEZA PROCEED TO PHANGODE RESERVE, LOADING AND OFF LOADING ALONG THE ROAD, PROCEED TO EZIMFABENI RESERVE, LOADING AND OFF LOADING ALONG THE ROAD, PROCEED TO DAMBA RESERVE LOADING ALONG THE ROAD, PROCEED TO DAMBA RESERVE LOADING AND OFF LOADING ALONG THE ROAD, PROCEED TO NHLONGA RESERVE LOADING AND OFF LOADING ALONG THE ROAD, PROCEED TO KWA-BRUSH RESERVE LOADING AND OFF LOADING AND TURN BACK TO KWADUVELA USING THE SAME ROUTE.

12.25



GAZETTE LGKZNG33-2022-NOV

12.26	KZPRERC2798304 - ULUNDI TO DUNDEE (LONG DISTANCE) FROM ULUNDI TAXI RANK TURN RIGHT TO JOIN PRINCESS MAGOGO AND TURN LEFT TO JOIN KING DINIZULU HIGHWAY JOIN R66, PROCEED TO ULUNDI19 AND TURN RIGHT TO JOIN R34 PROCEED AND TURN LEFT TO JOIN R33, TURN LEFT AND PROCEED WITH R33 TO DUNDEE AND TURN RIGHT TAXI RANK. OFFLOAD AND LOAD PASSENGERS BACK TO ULUNDI USING THE SAME ROUTE.
12.27	KZPRERC2798353 - ULUNDI TO NEWCASTLE (LONG DISTANCE) FROM ULUNDI PLAZA TAXI RANK TURN RIGHT TO JOIN PRINCESS MAGOGO TURN LEFT TO JOIN KING DINUZULU HIGHWAY JOIN R66 TURN RIGHT TO JOIN R34 PROCEED AND TURN LEFT TO JOIN R 33 AND TURN LEFT PROCEED AND TURN RIGHT AT BLOOD RIVER INTERSECTION, PROCEED TURN LEFT TO JOIN P483 TURN LEFT TO JOIN N11 TURN RIGHT TO JOIN ALLEN STREET JOIN MURCHISON STREET AND TURN TO NEWCASTLE TAXI RANK USING VOORTREKKER STREET DROP PASSENGERS, PICK UP PASSENGERS AND RETURN TO ULUNDI USING THE SAME ROUTE.
12.28	KZPRERC2798402 - ULUNDI TO LADYSMITH (LONG DISTANCE) FROM ULUNDI TAXI RANK TURN RIGHT TO JOIN PRINCESS MAGOGO STREET, TURN LEFT TO JOIN KING DINUZULU HIGHWAY, PROCEED TO ULUNDI 19 TURN RIGHT TO JOIN R34, PROCEED TO R33, PROCEED TO DUNDEE PROCEED TO R602, PROCEED TO N11 BECOMING NEWCASTLE ROAD, PROCEED TO LADYSMITH TAXI RANK ON QUEEN STREET OFF LOADING AND LOADING AND BACK TO ULUNDI USING THE SAME ROUTE.
12.29	KZPRERC2798206 - ULUNDI VIA KWADUVELA TO JOHANNESBURG (LONG DISTANCE) FROM ULUNDI TAXI RANK TURN RIGHT TO JOIN PRINCESS MAGOGO STREET AND TURN RIGHT TO JOIN KING DINIZULU HIGHWAY AND TURN LEFT TO JOIN PS22 PROCEED TO MADAKA RESERVE, PROCEED TO MAME RESERVE, PROCEED WITH PS22/R66 AND TURN LEFT TO P487 TO KWACEZA PROCEED TO PHANGODE RESERVE, PROCEED TO EZIMFABENI RESERVE, PROCEED TO DLABANE RESERVE PROCEED, TO DAMBA RESERVE PROCEED TO NHLONGA RESERVE, PROCEED TO KWABRUSH RESERVE, TURN WITH D1722 TO RESERVE, PROCEED TO KWADUVELA RESERVE PROCEED TO THULASIZWE/CEZA HOSPITAL, PROCEED TO MHONGOZINI SCHOOL PROCEED TO KWADUVELA LOADING PROCEED TO P487, TURN RIGHT TO JOIN R34, AND TURN RIGHT TOWARDS VRYHEID, AND TURN LEFT TO JOIN R33 TURN RIGHT PROCEED TO JOIN N11 PROCEED TO VOLKRUST PROCEED TO R23, PROCEED TO N3, PROCEED TO M2 PROCEED TO JOIN RISSIK STREET PROCEED TO PARK CITY RANK, LOADING AND OFF LOADING ALONG THE ROAD AND TURN BACK TO ULUNDI USING THE SAME ROUTE.



LGKZNG33-2022-NOV

1)	Application Number: APP0142989	2)	Gazette Number: LGKZNG33-2022-NOV
3)	Applicant: SG SHANGASE ID NO. 5710230761081 Association: MAHLABATHINI-ULUNDI TRANS. ASSOCIATION	4)	Applicant Address: P O BOX 913 ULUNDI 3838
5)	Existing Licence Holder: NOT APPLICABLE ID NO. NOT APPLICABLE	6)	Existing Licence Holder Address: NOT APPLICABLE
7)	Type of application: ADD AUTHORISATIONS/ROUTES	8)	Operating Licence Number: LGKZN0803001517
9)	Vehicle Type: MINIBUS	10)	1 X 13 (SEATED) + 0 (STANDING)
11)	Region: ZULULAND		
12.1	KZPRERC2797030 - ULUNDI TO MABEDLANA (LOCAL) FROM ULUNDI PLAZA TAXI RANK TURN RIGHT TO JOIN PRINCESS MAGOGG GUMEDE STREET WHICH BECOMES UMKHULUTSHANE STREET AND TURN LOADING AND OFFLOADING ALONG THE ROAD, TURN RIGHT ON THE RESE OFFLOADING ALONG THE ROAD AND TURN BACK TO ULUNDI PLAZA TAXI R	TO JOIN	P734 ROAD TO NDLOVANE HIGH SCHOOL ROAD.GO STRAIGHT, ANKS TOWARDS MHLAHLANE RESERVE LOADING AND
12.2	KZPRERC2797079 - ULUNDI TO MKHAZANA (LOCAL) FROM ULUNDI PLAZA TAXI RANK TURN RIGHT TO JOIN PRINCESS MAGOGC LOADING ALONG THE ROAD STRAIGHT AND PASS MAQHINGA HIGH SCHOC BACK TOWARDS WHITE UMFOLOZI BRIDGE TOWARDS KWAMJIBHA RESER' ROUTE.	L TURN	RIGHT TOWARDS GODLUMKHONTO PRIMARY SCHOOL AND TURN
12.3	KZPRERC2797128 - ULUNDI TO UNIT A (LOCAL) FROM ULUNDI PLAZA TAXI RANK TURN RIGHT TO JOIN PRINCESS MAGOGO MNYAMANA ROAD TURN LEFT TO JOIN MFOLOZI STREET AND TURN BACK		
12.4	KZPRERC2797177 - ULUNDI TO UNIT C & D (LOCAL) FROM ULUNDI PLAZA TAXI RANK TURN RIGHT TO JOIN PRINCESS MAGOGO PASS UNIT C LOADING AND OFF LOADING ALONG THE ROAD PASS, PRINCE SECTION D AND TURN LEFT TO JOIN DR. DENNIS MADIDE STREET PROCEE THE ROAD TURN RIGHT TO JON F.T MDLALOSE STREET LOADING AND OFF USING THE SAME ROUTE.	DABULA	AMANZI SCHOOL TURN RIGHT TO JOIN KING SHAKA STREET TO EMTHONJANENI STREET LOADING AND OFF LOADING ALONG
12.5	KZPRERC2797226 - ULUNDI TO MASHONA (LOCAL) FROM ULUNDI PLAZA TAXI RANK TURN RIGHT TO JOIN PRINCESS MAGOGC LOADING ALONG THE ROAD, PASS MAHLABATHINI PRIMARY SCHOOL TURN PROCEED TO ST. FRANCIS HOSPITAL AND TURN BACK TO ULUNDI PLAZA T	N RIGHT	TO JOIN P702 LOADING AND OFF LOADING ALONG THE ROAD
12.6	KZPRERC2797275 - ULUNDI TO NKONJENI (LOCAL) FROM ULUNDI PLAZA TAXI RANK TURN RIGHT TO JOIN PRINCESS MAGOGC JOIN P244/MAYIWANE-MASHONA JUNCTION TURN RIGHT WITH D1721 TO NI PROCEED TO KWAPHINDANGENE RESERVE LOADING AND OFF LOADING A LOADING ALONG THE ROAD, PROCEED WITH D1717 TO VEZUNYAWO AND RANK USING THE SAME ROUTE.	KONJENI LONG TH	HOSPITAL LOADING AND OFF LOADING ALONG THE ROAD HE ROAD, PROCEED TO KWANGILAZI STORE LOADING AND OFF
12.7	KZPRERC2797324 - ULUNDI TO NHLAZATSHE (LOCAL) FROM ULUNDI PLAZA TAXI RANK TURN RIGHT TO JOIN PRINCESS MAGOGG LEFT WITH P244 PROCEED TO MHLAHLANE RESERVE LOADING AND OFF LI NHLAZATSHE RESERVE LOADING AND OFF LOADING ALONG THE ROAD AN	OADING A	ALONG THE ROAD, PASS THWASANE HIGH SCHOOL PROCEED TO
12.8	KZPRERC2797373 - ULUNDI TO XOLO \ LOMO (LOCAL) FROM ULUNDI PLAZA TAXI RANK TURN RIGHT TO JOIN PRINCESS MAGOGO RIGHT TO JOIN P702 PROCEED AND PASS MASHONA, PASS ST FRANSIS, P, ROAD AND PROCEED TO XOLO LOADING AND OFF LOADING ALONG THE R ALONG THE ROAD AND TURN LEFT TO XASANA RESERVE LOADING AND OF LOMO RESERVE LOADING AND OFF LOADING ALONG THE ROAD ,PROCEEL PROCEED WITH P702 AND PASS LOMO CLINIC LOADING AND OFF LOADING WITHP702 LOADING AND OFF LOADING ALONG THE ROAD AND TURN BACK	ASS KWA ROAD PR FF LOADI D TO ISIP G ALONG	NUTHELA RESERVE, LOADING AND OFF LOADING ALONG THE OCEED TO ISPHIVA RESERVELOMO LOADING AND OFF LOADING NG ALONG THE ROAD.AND TURN BACK TO P702 PROCEED TO HIVA RESERVE LOADING AND OFF LOADING ALONG THE ROAD THE ROAD AND PASS MTHUNZIWOXOLO SCHOOL PROCEED
12.9	KZPRERC2797422 - ULUNDI TO NTANDAKUWELA (LOCAL). FROM ULUNDI PLAZA TAXI RANK TURN RIGHT TO JOIN PRINCESS MAGOGO RIGHT TO JOIN P702 AND PROCEED TO NTANDAKUWELA RESERVE LOADING RESERVE LOADING AND OFF LOADING ALONG THE ROAD, PROCEED TO SA ALONG THE ROAD AND TURN BACK TO ULUNDI –PLAZA TAXI RANK USING T	NG AND C ANGOYAI	OFF LOADING ALONG THE ROAD, PROCEED TO MANEKWANE NE RESERVE LOADING AND OFF LOADING AND OFF LOADING
12.10	KZPRERC2797471 - ULUNDI TO WELA (LOCAL) FROM ULUNDI-PLAZA TAXI RANK TURN RIIGHT TO JOIN PRINCESS MAGOOG WITH P702 AND TURN RIIGHT TO WELA RESERVE LOADING AND OFF LOADI WITH SAME ROUTE TO ULUNDI-PLAZA TAXI RANK.		
12.11	KZPRERC2797520 - ULUNDI TO ZONDELA (LOCAL) FROM ULUNDI – PLAZA TAXI RANK TURN LEFT TO JOIN PRINCESS MAGOGO JOIN KING MPANDE STREET, PASS KING MAGEBA PUBLIC SCHOOL AND BA		
12.12	KZPRERC2797569 - ULUNDI TO THOKOZA (LOCAL) FROM ULUNDI – PLAZA TAXI RANK TURN RIGHT TO JOIN PRINCESS MAGOC KING CETSHWAYO HIGHWAYNP700 TURN RIGHT TOWARDS THENGISANGAY LOADING ALONG THE ROAD PROCEED TO THOKOZA RESERVE AND RETUF	E PRIMA	RY SCHOOL AND PASS THOKOZA STORE LOADING AND OFF
12.13	KZPRERC2797618 - ULUNDI TO EZIHLABENI (LOCAL) FROM ULUNDI-PLAZA TAXI RANK TURN RIGHT TO JOIN PRINCESS MAGOGO JOIN KING CETSHWAYO)P700 PASS ONDINI MUSEUM TURN LEFT TO NDAYI ULUNDI PLAZA TAXI RANK WITH SAME ROUTE.		



LGKZNG33-2022-NOV

REGION: ALL

KZPRERC2797667 - ULUNDI TO NHLUNGWANE (LOCAL)
FROM ULUNDI - PLAZA TAXI RANK TURN RIGHT TO JOIN PRINCESS MAGOGO AND TURN LEFT TO JOIN KING CETSHWAYO HIGHWAY \P700 PASS
NQUNQE PRIMARY SCHOOL, PASS MLABA TRIBAL AUTHORITY SCHOOL, TURN LEFT TO NTILINGWE RESERVE LOADING AND OFF LOADING ALONG
THE ROAD AND TURN BACK TO P700 TURN LEFT TO KWATHUTHU, PROCEED TO NKONJANE LOADING AND OFF LOADING ALONG THE ROAD, AND
TURN BACK TO P700, TURN LEFT TO NTABANKULU RESERVE LOADING AND OFF LOADING ALONG THE ROAD. TURN BACK TO P700 PROCEED TO
DINDI RESERVE WITH P700 LOADING AND OFF LOADING ALONG THE ROAD, TURN RIGHT WITH D1702 TO NJOMELWANE RESERVE LOADING AND OFF
LOADING ALONG THE ROAD AND TURN BACK TO P700 PROCEED AND PASS NHLUNGWANE HIGH SCHOOL TURN LEFT TO ZILULWANE RESERVE
LOADING ALONG THE ROAD AND BACK TO P700 PROCEED AND TURN RIGHT WITH D1733 TO NOULWANE RESERVE LOADING AND OFF
LOADING ALONG THE ROAD AND BACK TO P700 PROCEED AND TURN LEFT WITH HLUSHWANA PRIMARY SCHOOL TO BHEKIMBAZO RESERVE AND
BACK TO ULUNDI-PLAZA TAXI RANK USING THE SAME ROUTE. 12.14

BACK TO ULUNDI-PLAZA TAXI RANK USING THE SAME ROUTE

KZPRERC2797716 - ULUNDI TO OKHUKHO (LOCAL) FROM ULUNDI PLAZA TAXI RANK TURN RIGHT TO JOIN PRINCESS MAGOGO STREET, AND TURN LEFT TO JOIN KING DINIZULU HIGHWAY AND TURN LEFT TO KING CETSHWAYO\P700 PASS MGABABA RESERVE LOADING AND OFF LOADING ALONG THE ROAD PROCEED TO OKHUKHO MINE AND TURN BACK TO ULUNDI PLAZA TAXI RANK USING THE SAME ROUTE.

12.16

12.15

KZPRERC2797765 - ULUNDI TO DUMANENI (LOCAL) FROM ULUNDI PLAZA TAXI RANK TURN RIGHT TO JOIN PRINCESS MAGOGO STREET AND TURN LEFT TO KING CETSHWAYO\P700 AND TURN RIGHT TO DUMANENI RESERVE LOADING AND OFF LOADING ALONG THE ROAD PASS TSHENILOLWAZI SCHOOL PROCEED TO DUMANENI AND PASS KWAMAYISE STORE AND PROCEED TO EKUJULENI SCHOOL AND TURN BACK TO ULUNDI-PLAZA TAXI RANK USING THE SAME ROUTE

12.17 KZPRERC2797814 - ULUNDI TO HLOPHEKHULU (LOCAL)

FROM ULUNDI-PLAZA TAXI RANK TURN RIGHT TO PRINCESS MAGOGO STREET AND TURN LEFT TO KING DINIZULU HIGHWAY AND TURN LEFT TO KING CETSHWAYO AND TURN LEFT WITH D1700 PROCEED TO HLOPHEKHULU TURN RIGHT TO D1715 PASS KWAGIJIMA STORE AND TURN BACK AND TURN BACK AND TURN BACK AT HLOPHEKHULU RESERVE AND TURN BACK TO ULUNDI-PLAZA TAXI RANK USING THE SAME ROUTE.

12.18

KZPRERC2797863 - ULUNDI TO KWACEZA (LOCAL)
FROM ULUNDI PLAZA TAXI RANK ASSOCIATION TURN RIGHT TO JOIN PRINCESS MAGOGO STREET AND TURN RIGHT TO JOIN KING DINUZULU
HIGHWAY PROCEED TO JOIN P522,PROCEED TO MADAKA RESERVE LOADING AND OFF LOADING ALONG THE ROAD, PROCEED TO NDINDE RESERVE
LOADING AND OFF LOADING ALONG THE ROAD, PROCEED TO MAME RESERVE, LOADING AND OFF LOADING ALONG THE ROAD PROCEED WITH
P52/R66 AND TURN LEFT WITH P487 TO KWACEZA PROCEED TO PHANGODE RESERVE LOADING AND OFF LOADIND ALONG THE ROAD, PROCEED
TO EZIMFABENI RESERVE LOADING AND OFF LOADING ALONG THE ROAD, PROCEED ROAD, PROCEED TO DAMBA RESERVE LOADING AND OFF LOADING ALONG THE ROAD, PROCEED TO MILONGA RESERVE LOADING AND OFF LOADING AND HOSPITAL AND TURN BACK TO CEZA HOSPITAL, PROCEED TO MPHONGOZINI SCHOOL LOADING AND OFF LOADING ALONG THE ROAD AND BACK TO ULUNDI PLAZA TAXI RANK USING THE SAME ROUTE.

12.19

KZPRERC2797912 - ULUNDI TO ISITETEMUN IDLEBE (LOCAL)
FROM ULUNDI-TAXI RANK AND TURN RIGHT TO JOIN PRINCESS MAGOGO STREET AND TURN RIGHT TO JOIN KING DINIZULU HIGHWAY AND TURN
LEFT TO JOIN P244 AND PROCEED PASS NKONJENI AREA, AND PROCEED TO MHLAHLANE RESERVE AND TURN RIGHT TO JOIN P704 PROCEED TO
KWAMAHLEZA RESERVE AND TURN RIGHT TO JOIN 2292, PROCEED TO GOQO RESERVE, PROCEED TO KWANGENETSHENI RESERVE AND TURN BACK
TO JOIN P704, PROCEED AND PASS IDLEBE STORE AND TURN RIGHT TO D1718, PASS IDLEBE SCHOOL AND TURN RIGHT WITH 2293 PROCEED TO
OGODWENI RESERVE PROCEED TO D1718 AND TURN RIGHT WITH P704 PASS MWELASE PRIMARY SCHOOL PROCEED TO MLOVU RESERVE AND
TURN BACK WITH P704 AND TURN RIGHT WITH D1719 TO ISITETEMU RESERVE LOADING AND OFF LOADING ALONG THE ROAD AND TURN BACK TO
ULUNDI -PLAZA TAXI RANK USING THE SAME ROUTE.

12.20 KZPRERC2797961 - ULUNDI TO OSUTHU (LOCAL)

TO FROM ULUNDI PLAZA TAXI RANK TURN RIGHT TO JOIN PRINCESS MAGOGO STREET AND TURN RIGHT TO JOIN KING DINIZULU HIGHWAY PROCEED TO P522 PASS NDINDE RESERVE PROCEED PASS KWAMAME TURN LEFT WITH D1820 TO OSUTU RESERVE LOADING AND OFF LOADING ALONG THE ROAD PROCEED PASS SONKESHANA PRIMARY SCHOOL LOADING AND OFF LOADING ALONG THE ROAD ,PROCEED AND PASS OSUTHU SCHOOL LOADING AND OFF LOADING ALONG THE ROAD PROCEED AND PASS QUEEN KAMSWELI SCHOOL LOADING AND OFF LOADING ALONG THE ROAD AND PROCEED TO OSUTHU TAXI RANK LOADING AND OFF LOADING ALONG THE ROAD AND TURN BACK TO ULUNDI PLAZA TAXI RANK USING THE SAME ROUTE

12.21

KZPRERC2798010 - ULUNDI TO ESIGODIPHOLA (LOCAL)
FROM ULUNDI PLAZA TAXI RANK AND TURN RIGHT TO JOIN PRINCESS MAGOGO STREET AND TURN LEFT TO JOIN KING DINIZULU HIGHWAY AND
TURN RIGHT TO JOIN R34 LOADING AND OFF LOADING ALONG THE ROAD PROCEED AND PASS MAKHOSINI RESERVE AND TURN RIGHT TO
LANDULWAZI PRIMARY SCHOOL AND PROCEED TO ESIGODIPHOLA RESERVE LOADING AND OFF LOADING ALONG THE ROAD, PROCEED AND PASS
LANDULWAZI PRIMARY SCHOOL LOADING AND OFF LOADING ALONG THE ROAD AND TURN BACK TO ULUNDI PLAZA TAXI RANK USING THE SAME ROUTE DETAILED

KZPRERC2798059 - ULUNDI TO DENNY DALTON (LOCAL) FROM ULUNDI PLAZA TAXI RANK AND TURN RIGHT TO JOIN PRINCESS MAGOGO STREET AND TURN LEFT TO JOIN KING DINIZULU HIGHWAY PROCEED TO ULUNDI 19 WITH P52 AND TURN HIGHT TO JOIN PHINCESS MAGGIGS STREET AND TURN LEFT TO JOIN KING DINIZULU HIGHWAY
PROCEED TO ULUNDI 19 WITH P52 AND TURN RIGHT TO JOIN R34, PROCEED TO EMAKHOSINI RESERVE LOADING AND OFF LOADING ALLONG THE
PROCEED AND CROSS MAPHOMA BRIDGE PASS MPOFAZANA CRÈCHE PROCEED TO P47 AND TURN RIGHT TO DENNY DALTON PASS MDUMEZWENI
STORE LOADING AND OFF LOADING ALONG THE ROAD PROCEED AND TURN RIGHT WITH PASS BUHLEBELANGA SCHOOL LOADING AND OFF
LOADING ALONG THE ROAD AND TURN LEFT PASS MPUNGAMHLOPHE POLICE STATION LOADING AND OFF LOADING ALONG THE ROAD PASS
PENTECOSTAL CHURCH LOADING AND OFF LOADING ALONG THE ROAD PROCEED WITH D 3142 LOADING AND OFF LOADING ALONG THE ROAD AND TURN LEFT WITH D 3144 PROCEED TO EZIBOMVU RESERVE AND TURN BACK TO ULUNDI-PLAZA TAXI RANK USING THE SAME ROUTE

12.23

KZPRERC2798108 - ULUNDI TO BABANANGO (LOCAL DISTANCE)
FROM ULUNDI – PLAZA TAXI RANK AND TURN RIGHT TO JOIN PRINCESS MAGOGO STREET AND TURN LEFT TO JOIN KING DINIZULU HIGHWAY, AND
PROCEED TO ULUNDI 19 WITH R 66 TO JOIN R34 PASS EMAKHOSINI RESERVE AND TURN LEFT TO BABANANGO RESERVE WITH P432 LOADING AND
OFF LOADING ALONG THE ROAD PROCEED WITH P432 TO BABANAGO PASS KONINGSDAL FARM PROCEED AND CROSS MPEMBENI BRIDGE
PROCEED TO P250,LOADING AND OFF LOADING ALONG THE ROAD TURN RIGHT TO JOIN P48 PROCEED TO BABANANGO LOADING AND OFF LOADING ALONG THE ROAD, PASS BABANANGO VILLAGE PROCEED TO BABANANGO TAXI RANK AND TURN BACK TO ULUNDI -PLAZA TAXI RANK USING THE

KZPRERC2798157 - ULUNDI VIA KWACEZA TO VRYHEID (LONG DISTANCE) 12.24

FROM ULUNDI-PLAZA TAXI RANK TURN RIGHT TO JOIN PRINCESS MAGOGO STREET AND TURN RIGHT TO JOIN KING DINIZULU HIGHWAY PROCEED TO JOIN P522, PROCEED TO MADAKA RESERVE LOADING AND OFF LOADING ALONG THE ROAD, PROCEED TO NDINDE RESERVE LOADING AND OFF LOADING ALONG THE ROAD, PROCEED TO MAME RESERVE, LOADING AND OFF LOADING ALONG THE ROAD PROCEED WITH P522\ R66 AND TURN LOADING ALONG THE HOAD, PROCEED TO MAME RESERVE, LOADING AND OFF LOADING ALONG THE HOAD PROCEED WITH PS221 466 AND TURN LEFT TO KWA-CEZA PROCEED TO PHANGODE RESERVE, LOADING AND OFF LOADING ALONG THE ROAD, PROCEED TO EZIMFABENI RESERVE, LOADING AND OFF LOADING ALONG THE ROAD, PROCEED TO DAMBA RESERVE LOADING ALONG THE ROAD, PROCEED TO DAMBA RESERVE LOADING AND OFF LOADING ALONG THE ROAD, PROCEED TO NHLONGA RESERVE LOADING AND OFF LOADING ALONG THE ROAD, PROCEED TO KWA-BRUSH RESERVE LOADING AND OFF LOADING AND TURN BACK TO KWADUVELA USING THE SAME ROUTE.

12.25



LGKZNG33-2022-NOV REGION: ALL

12.26	KZPRERC2798304 - ULUNDI TO DUNDEE (LONG DISTANCE) FROM ULUNDI TAXI RANK TURN RIGHT TO JOIN PRINCESS MAGOGO AND TURN LEFT TO JOIN KING DINIZULU HIGHWAY JOIN R66, PROCEED TO ULUNDII9 AND TURN RIGHT TO JOIN R34 PROCEED AND TURN LEFT TO JOIN R33, TURN LEFT AND PROCEED WITH R33 TO DUNDEE AND TURN RIGHT TAXI RANK. OFFLOAD AND LOAD PASSENGERS BACK TO ULUNDI USING THE SAME ROUTE.
12.27	KZPRERC2798353 - ULUNDI TO NEWCASTLE (LONG DISTANCE) FROM ULUNDI PLAZA TAXI RANK TURN RIGHT TO JOIN PRINCESS MAGOGO TURN LEFT TO JOIN KING DINUZULU HIGHWAY JOIN R66 TURN RIGHT TO JOIN R34 PROCEED AND TURN LEFT TO JOIN R 33 AND TURN LEFT PROCEED AND TURN RIGHT AT BLOOD RIVER INTERSECTION, PROCEED TURN LEFT TO JOIN P483 TURN LEFT TO JOIN N11 TURN RIGHT TO JOIN ALLEN STREET JOIN MURCHISON STREET AND TURN TO NEWCASTLE TAXI RANK USING VOORTREKKER STREET DROP PASSENGERS, PICK UP PASSENGERS AND RETURN TO ULUNDI USING THE SAME ROUTE.
12.28	KZPRERC2798402 - ULUNDI TO LADYSMITH (LONG DISTANCE) FROM ULUNDI TAXI RANK TURN RIGHT TO JOIN PRINCESS MAGOGO STREET, TURN LEFT TO JOIN KING DINUZULU HIGHWAY, PROCEED TO ULUNDI 19 TURN RIGHT TO JOIN R34, PROCEED TO R33, PROCEED TO DUNDEE PROCEED TO R602, PROCEED TO N11 BECOMING NEWCASTLE ROAD, PROCEED TO LADYSMITH TAXI RANK ON QUEEN STREET OFF LOADING AND LOADING AND BACK TO ULUNDI USING THE SAME ROUTE.
12.29	KZPRERC2798206 - ULUNDI VIA KWADUVELA TO JOHANNESBURG (LONG DISTANCE) FROM ULUNDI TAXI RANK TURN RIGHT TO JOIN PRINCESS MAGOGO STREET AND TURN RIGHT TO JOIN KING DINIZULU HIGHWAY AND TURN LEFT TO JOIN PS22 PROCEED TO MADAKA RESERVE, PROCEED TO MAME RESERVE, PROCEED WITH PS22/R66 AND TURN LEFT TO P487 TO KWACEZA PROCEED TO PHANGODE RESERVE, PROCEED TO EZIMFABENI RESERVE, PROCEED TO DLABANE RESERVE PROCEED, TO DAMBA RESERVE PROCEED TO NHLONGA RESERVE, PROCEED TO KWABRUSH RESERVE, TURN WITH D1722 TO RESERVE, PROCEED TO KWADUVELA RESERVE PROCEED TO THULASIZWEVCEZA HOSPITAL, PROCEED TO MHONGOZINI SCHOOL PROCEED TO WADUVELA LOADING PROCEED TO P487, TURN RIGHT TO JOIN R34, AND TURN RIGHT TOWARDS VRYHEID, AND TURN LEFT TO JOIN R33 TURN RIGHT PROCEED TO JOIN N11 PROCEED TO VOLKRUST PROCEED TO R23, PROCEED TO N3, PROCEED TO M2 PROCEED TO JOIN RISSIK STREET PROCEED TO PARK CITY RANK, LOADING AND DEF LOADING ALONG THE ROAD AND TURN BACK TO IN JUND LUSING THE SAME ROUTE



LGKZNG33-2022-NOV

1)	Application Number: APP0142990	2)	Gazette Number: LGKZNG33-2022-NOV
3)	Applicant: MF MAZIBUKO ID NO. 6104046082081	4)	Applicant Address: PO BOX 24
	Association: MAHLABATHINI-ULUNDI TRANS. ASSOCIATION		MAHLABATHINI
5)	Existing Licence Holder: NOT APPLICABLE ID NO. NOT APPLICABLE	6)	3865 Existing Licence Holder Address: NOT APPLICABLE
7)	Type of application: ADD AUTHORISATIONS/ROUTES	8)	Operating Licence Number: LGKZN0803001378
9)	Vehicle Type: MINIBUS	10)	1 X 15 (SEATED) + 0 (STANDING)
11)	Region: ZULULAND		
12.1	KZPRERC2797030 - ULUNDI TO MABEDLANA (LOCAL) FROM ULUNDI PLAZA TAXI RANK TURN RIGHT TO JOIN PRINCESS MAGOGO GUMEDE STREET WHICH BECOMES UMKHULUTSHANE STREET AND TURN ' LOADING AND OFFLOADING ALONG THE ROAD, TURN RIGHT ON THE RESE OFFLOADING ALONG THE ROAD AND TURN BACK TO ULUNDI PLAZA TAXI RA	TO JOIN RVOIR TA	P734 ROAD TO NDLOVANE HIGH SCHOOL ROAD.GO STRAIGHT, ANKS TOWARDS MHLAHLANE RESERVE LOADING AND
12.2	KZPRERC2797079 - ULUNDI TO MKHAZANA (LOCAL) FROM ULUNDI PLAZA TAXI RANK TURN RIGHT TO JOIN PRINCESS MAGOGO LOADING ALONG THE ROAD STRAIGHT AND PASS MAQHINGA HIGH SCHOOL BACK TOWARDS WHITE UMFOLOZI BRIDGE TOWARDS KWAMJIBHA RESERV ROUTE.	L TURN I	RIGHT TOWARDS GODLUMKHONTO PRIMARY SCHOOL AND TURN
12.3	KZPRERC2797128 - ULUNDI TO UNIT A (LOCAL) FROM ULUNDI PLAZA TAXI RANK TURN RIGHT TO JOIN PRINCESS MAGOGO MNYAMANA ROAD TURN LEFT TO JOIN MFOLOZI STREET AND TURN BACK T		
12.4	KZPRERC2797177 - ULUNDI TO UNIT C & D (LOCAL) FROM ULUNDI PLAZA TAXI RANK TURN RIGHT TO JOIN PRINCESS MAGOGO PASS UNIT C LOADING AND OFF LOADING ALONG THE ROAD PASS, PRINCE SECTION D AND TURN LEFT TO JOIN DR. DENNIS MADIDE STREET PROCEEI THE ROAD TURN RIGHT TO JON F.T MDLALOSE STREET LOADING AND OFF USING THE SAME ROUTE.	DABULA DING TO	AMANZI SCHOOL TURN RIGHT TO JOIN KING SHAKA STREET TO EMTHONJANENI STREET LOADING AND OFF LOADING ALONG
12.5	KZPRERC2797226 - ULUNDI TO MASHONA (LOCAL) FROM ULUNDI PLAZA TAXI RANK TURN RIGHT TO JOIN PRINCESS MAGOGO LOADING ALONG THE ROAD, PASS MAHLABATHINI PRIMARY SCHOOL TURN PROCEED TO ST. FRANCIS HOSPITAL AND TURN BACK TO ULUNDI PLAZA TA	RIGHT 1	TO JOIN P702 LOADING AND OFF LOADING ALONG THE ROAD
12.6	KZPRERC2797275 - ULUNDI TO NKONJENI (LOCAL) FROM ULUNDI PLAZA TAXI RANK TURN RIGHT TO JOIN PRINCESS MAGOGO JOIN P244/MAYIWANE-MASHONA JUNCTION TURN RIGHT WITH D1721 TO NK PROCEED TO KWAPHINDANGENE RESERVE LOADING AND OFF LOADING AL LOADING ALONG THE ROAD, PROCEED WITH D1717 TO VEZUNYAWO AND RANK USING THE SAME ROUTE.	ONJENI ONG TH	HOSPITAL LOADING AND OFF LOADING ALONG THE ROAD IE ROAD, PROCEED TO KWANGILAZI STORE LOADING AND OFF
12.7	KZPRERC2797324 - ULUNDI TO NHLAZATSHE (LOCAL) FROM ULUNDI PLAZA TAXI RANK TURN RIGHT TO JOIN PRINCESS MAGOGO LEFT WITH P244 PROCEED TO MHLAHLANE RESERVE LOADING AND OFF LO NHLAZATSHE RESERVE LOADING AND OFF LOADING ALONG THE ROAD ANI	DADING A	ALONG THE ROAD, PASS THWASANE HIGH SCHOOL PROCEED TO
12.8	KZPRERC2797373 - ULUNDI TO XOLO \ LOMO (LOCAL) FROM ULUNDI PLAZA TAXI RANK TURN RIGHT TO JOIN PRINCESS MAGGOG RIGHT TO JOIN P702 PROCEED AND PASS MASHONA, PASS ST FRANSIS, PA ROAD AND PROCEED TO XOLO LOADING AND OFF LOADING ALONG THE RI ALONG THE ROAD AND TURN LEFT TO XASANA RESERVE LOADING AND OF LOMO RESERVE LOADING AND OFF LOADING ALONG THE ROAD, PROCEED PROCEED WITH P702 AND PASS LOMO CLINIC LOADING AND OFF LOADING WITHP702 LOADING AND OFF LOADING ALONG THE ROAD AND TURN BACK	SS KWA DAD PR F LOADI TO ISIPI ALONG	VUTHELA RESERVE, LOADING AND OFF LOADING ALONG THE OCEED TO ISPHIVA RESERVELLOMO LOADING AND OFF LOADING NG ALONG THE ROAD.AND TURN BACK TO P702 PROCEED TO HIVA RESERVE LOADING AND OFF LOADING ALONG THE ROAD THE ROAD AND PASS MTHUNZIWOXOLO SCHOOL PROCEED
12.9	KZPRERC2797422 - ULUNDI TO NTANDAKUWELA (LOCAL). FROM ULUNDI PLAZA TAXI RANK TURN RIGHT TO JOIN PRINCESS MAGOGO RIGHT TO JOIN P702 AND PROCEED TO NTANDAKUWELA RESERVE LOADIN RESERVE LOADING AND OFF LOADING ALONG THE ROAD, PROCEED TO SA ALONG THE ROAD AND TURN BACK TO ULUNDI –PLAZA TAXI RANK USING T	g and c Ngoyan	OFF LOADING ALONG THE ROAD, PROCEED TO MANEKWANE NE RESERVE LOADING AND OFF LOADING AND OFF LOADING
12.10	KZPRERC2797471 - ULUNDI TO WELA (LOCAL) FROM ULUNDI-PLAZA TAXI RANK TURN RIGHT TO JOIN PRINCESS MAGOOG WITH P702 AND TURN RIGHT TO WELA RESERVE LOADING AND OFF LOADIN WITH SAME ROUTE TO ULUNDI-PLAZA TAXI RANK.		
12.11	KZPRERC2797520 - ULUNDI TO ZONDELA (LOCAL) FROM ULUNDI – PLAZA TAXI RANK TURN LEFT TO JOIN PRINCESS MAGOGO JOIN KING MPANDE STREET, PASS KING MAGEBA PUBLIC SCHOOL AND BAC		
12.12	KZPRERC2797569 - ULUNDI TO THOKOZA (LOCAL) FROM ULUNDI – PLAZA TAXI RANK TURN RIGHT TO JOIN PRINCESS MAGOG KING CETSHWAYO HIGHWAYP700 TURN RIGHT TOWARDS THENGISANGAY LOADING ALONG THE ROAD PROCEED TO THOKOZA RESERVE AND RETURI	E PRIMA	RY SCHOOL AND PASS THOKOZA STORE LOADING AND OFF
12.13	KZPRERC2797618 - ULUNDI TO EZIHLABENI (LOCAL) FROM ULUNDI-PLAZA TAXI RANK TURN RIGHT TO JOIN PRINCESS MAGOGO JOIN KING CETSHWAYOVP700 PASS ONDINI MUSEUM TURN LEFT TO NDAYIN ULUNDI PLAZA TAXI RANK WITH SAME ROUTE.		



LGKZNG33-2022-NOV

REGION: ALL

KZPRERC2797667 - ULUNDI TO NHLUNGWANE (LOCAL)
FROM ULUNDI - PLAZA TAXI RANK TURN RIGHT TO JOIN PRINCESS MAGOGO AND TURN LEFT TO JOIN KING CETSHWAYO HIGHWAY \P700 PASS
NQUNQE PRIMARY SCHOOL, PASS MLABA TRIBAL AUTHORITY SCHOOL, TURN LEFT TO NTILINGWE RESERVE LOADING AND OFF LOADING ALONG
THE ROAD AND TURN BACK TO P700 TURN LEFT TO KWATHUTHU, PROCEED TO NKONJANE LOADING AND OFF LOADING ALONG THE ROAD, AND
TURN BACK TO P700, TURN LEFT TO NTABANKULU RESERVE LOADING AND OFF LOADING ALONG THE ROAD. TURN BACK TO P700 PROCEED TO
DINDI RESERVE WITH P700 LOADING AND OFF LOADING ALONG THE ROAD ,TURN RIGHT WITH D1702 TO NJOMELWANE RESERVE LOADING AND OFF
LOADING ALONG THE ROAD AND TURN BACK TO P700 PROCEED AND PASS NHLUNGWANE HIGH SCHOOL TURN LEFT TO ZILULWANE RESERVE
LOADING ALONG THE ROAD AND BACK TO P700 PROCEED AND TURN RIGHT WITH D1733 TO NOULWANE RESERVE LOADING AND OFF
LOADING ALONG THE ROAD AND BACK TO P700 PROCEED AND TURN LEFT WITH HLUSHWANA PRIMARY SCHOOL TO BHEKIMBAZO RESERVE AND
BACK TO ULUNDI-PLAZA TAXI RANK USING THE SAME ROUTE. 12.14

12.15 KZPRERC2797716 - ULUNDI TO OKHUKHO (LOCAL)

BACK TO ULUNDI-PLAZA TAXI RANK USING THE SAME ROUTE

FROM ULUNDI PLAZA TAXI RANK TURN RIGHT TO JOIN PRINCESS MAGOGO STREET, AND TURN LEFT TO JOIN KING DINIZULU HIGHWAY AND TURN LEFT TO KING CETSHWAYO\P700 PASS MGABABA RESERVE LOADING AND OFF LOADING ALONG THE ROAD PROCEED TO OKHUKHO MINE AND TURN BACK TO ULUNDI PLAZA TAXI RANK USING THE SAME ROUTE.

12.16

KZPRERC2797765 - ULUNDI TO DUMANENI (LOCAL) FROM ULUNDI PLAZA TAXI RANK TURN RIGHT TO JOIN PRINCESS MAGOGO STREET AND TURN LEFT TO KING CETSHWAYO\P700 AND TURN RIGHT TO DUMANENI RESERVE LOADING AND OFF LOADING ALONG THE ROAD PASS TSHENILOLWAZI SCHOOL PROCEED TO DUMANENI AND PASS KWAMAYISE STORE AND PROCEED TO EKUJULENI SCHOOL AND TURN BACK TO ULUNDI-PLAZA TAXI RANK USING THE SAME ROUTE

KZPRERC2797814 - ULUNDI TO HLOPHEKHULU (LOCAL) 12.17

FROM ULUNDI-PLAZA TAXI RANK TURN RIGHT TO PRINCESS MAGOGO STREET AND TURN LEFT TO KING DINIZULU HIGHWAY AND TURN LEFT TO KING CETSHWAYO AND TURN LEFT WITH D1700 PROCEED TO HLOPHEKHULU TURN RIGHT TO D1715 PASS KWAGIJIMA STORE AND TURN BACK AND TURN BACK AND TURN BACK AT HLOPHEKHULU RESERVE AND TURN BACK TO ULUNDI-PLAZA TAXI RANK USING THE SAME ROUTE.

12.18

KZPRERC2797863 - ULUNDI TO KWACEZA (LOCAL)
FROM ULUNDI PLAZA TAXI RANK ASSOCIATION TURN RIGHT TO JOIN PRINCESS MAGOGO STREET AND TURN RIGHT TO JOIN KING DINUZULU
HIGHWAY PROCEED TO JOIN P522,PROCEED TO MADAKA RESERVE LOADING AND OFF LOADING ALONG THE ROAD, PROCEED TO NDINDE RESERVE
LOADING AND OFF LOADING ALONG THE ROAD, PROCEED TO MAME RESERVE, LOADING AND OFF LOADING ALONG THE ROAD PROCEED WITH
P52/R66 AND TURN LEFT WITH P487 TO KWACEZA PROCEED TO PHANGODE RESERVE LOADING AND OFF LOADIND ALONG THE ROAD, PROCEED
TO EZIMFABENI RESERVE LOADING AND OFF LOADING ALONG THE ROAD, PROCEED ROAD, PROCEED TO DAMBA RESERVE LOADING AND OFF LOADING ALONG THE ROAD, PROCEED TO MILONGA RESERVE LOADING AND OFF LOADING AND HOSPITAL AND TURN BACK TO CEZA HOSPITAL, PROCEED TO MPHONGOZINI SCHOOL LOADING AND OFF LOADING ALONG THE ROAD AND BACK TO ULUNDI PLAZA TAXI RANK USING THE SAME ROUTE.

12.19

KZPRERC2797912 - ULUNDI TO ISITETEMUN IDLEBE (LOCAL)
FROM ULUNDI-TAXI RANK AND TURN RIGHT TO JOIN PRINCESS MAGOGO STREET AND TURN RIGHT TO JOIN KING DINIZULU HIGHWAY AND TURN
LEFT TO JOIN P244 AND PROCEED PASS NKONJENI AREA, AND PROCEED TO MHLAHLANE RESERVE AND TURN RIGHT TO JOIN P704 PROCEED TO
KWAMAHLEZA RESERVE AND TURN RIGHT TO JOIN 2292, PROCEED TO GOQO RESERVE, PROCEED TO KWANGENETSHENI RESERVE AND TURN BACK
TO JOIN P704, PROCEED AND PASS IDLEBE STORE AND TURN RIGHT TO D1718, PASS IDLEBE SCHOOL AND TURN RIGHT WITH 2293 PROCEED TO
OGODWENI RESERVE PROCEED TO D1718 AND TURN RIGHT WITH P704 PASS MWELASE PRIMARY SCHOOL PROCEED TO MLOVU RESERVE AND
TURN BACK WITH P704 AND TURN RIGHT WITH D1719 TO ISITETEMU RESERVE LOADING AND OFF LOADING ALONG THE ROAD AND TURN BACK TO
ULUNDI -PLAZA TAXI RANK USING THE SAME ROUTE.

12.20 KZPRERC2797961 - ULUNDI TO OSUTHU (LOCAL)

TO FROM ULUNDI PLAZA TAXI RANK TURN RIGHT TO JOIN PRINCESS MAGOGO STREET AND TURN RIGHT TO JOIN KING DINIZULU HIGHWAY PROCEED TO P522 PASS NDINDE RESERVE PROCEED PASS KWAMAME TURN LEFT WITH D1820 TO OSUTU RESERVE LOADING AND OFF LOADING ALONG THE ROAD PROCEED PASS SONKESHANA PRIMARY SCHOOL LOADING AND OFF LOADING ALONG THE ROAD ,PROCEED AND PASS OSUTHU SCHOOL LOADING AND OFF LOADING ALONG THE ROAD PROCEED AND PASS QUEEN KAMSWELI SCHOOL LOADING AND OFF LOADING ALONG THE ROAD AND PROCEED TO OSUTHU TAXI RANK LOADING AND OFF LOADING ALONG THE ROAD AND TURN BACK TO ULUNDI PLAZA TAXI RANK USING THE SAME ROUTE

12.21

KZPRERC2798010 - ULUNDI TO ESIGODIPHOLA (LOCAL)
FROM ULUNDI PLAZA TAXI RANK AND TURN RIGHT TO JOIN PRINCESS MAGOGO STREET AND TURN LEFT TO JOIN KING DINIZULU HIGHWAY AND
TURN RIGHT TO JOIN R34 LOADING AND OFF LOADING ALONG THE ROAD PROCEED AND PASS MAKHOSINI RESERVE AND TURN RIGHT TO
LANDULWAZI PRIMARY SCHOOL AND PROCEED TO ESIGODIPHOLA RESERVE LOADING AND OFF LOADING ALONG THE ROAD, PROCEED AND PASS
LANDULWAZI PRIMARY SCHOOL LOADING AND OFF LOADING ALONG THE ROAD AND TURN BACK TO ULUNDI PLAZA TAXI RANK USING THE SAME ROUTE DETAILED

KZPRERC2798059 - ULUNDI TO DENNY DALTON (LOCAL) FROM ULUNDI PLAZA TAXI RANK AND TURN RIGHT TO JOIN PRINCESS MAGOGO STREET AND TURN LEFT TO JOIN KING DINIZULU HIGHWAY PROCEED TO ULUNDI 19 WITH P52 AND TURN HIGHT TO JOIN PHINCESS MAGGIGS STREET AND TURN LEFT TO JOIN KING DINIZULU HIGHWAY
PROCEED TO ULUNDI 19 WITH P52 AND TURN RIGHT TO JOIN R34, PROCEED TO EMAKHOSINI RESERVE LOADING AND OFF LOADING ALLONG THE
PROCEED AND CROSS MAPHOMA BRIDGE PASS MPOFAZANA CRÈCHE PROCEED TO P47 AND TURN RIGHT TO DENNY DALTON PASS MDUMEZWENI
STORE LOADING AND OFF LOADING ALONG THE ROAD PROCEED AND TURN RIGHT WITH PASS BUHLEBELANGA SCHOOL LOADING AND OFF
LOADING ALONG THE ROAD AND TURN LEFT PASS MPUNGAMHLOPHE POLICE STATION LOADING AND OFF LOADING ALONG THE ROAD PASS
PENTECOSTAL CHURCH LOADING AND OFF LOADING ALONG THE ROAD PROCEED WITH D 3142 LOADING AND OFF LOADING ALONG THE ROAD AND TURN LEFT WITH D 3144 PROCEED TO EZIBOMVU RESERVE AND TURN BACK TO ULUNDI-PLAZA TAXI RANK USING THE SAME ROUTE

12.23

KZPRERC2798108 - ULUNDI TO BABANANGO (LOCAL DISTANCE)
FROM ULUNDI – PLAZA TAXI RANK AND TURN RIGHT TO JOIN PRINCESS MAGOGO STREET AND TURN LEFT TO JOIN KING DINIZULU HIGHWAY, AND
PROCEED TO ULUNDI 19 WITH R 66 TO JOIN R34 PASS EMAKHOSINI RESERVE AND TURN LEFT TO BABANANGO RESERVE WITH P432 LOADING AND
OFF LOADING ALONG THE ROAD PROCEED WITH P432 TO BABANAGO PASS KONINGSDAL FARM PROCEED AND CROSS MPEMBENI BRIDGE
PROCEED TO P250,LOADING AND OFF LOADING ALONG THE ROAD TURN RIGHT TO JOIN P48 PROCEED TO BABANANGO LOADING AND OFF LOADING ALONG THE ROAD, PASS BABANANGO VILLAGE PROCEED TO BABANANGO TAXI RANK AND TURN BACK TO ULUNDI -PLAZA TAXI RANK USING THE

KZPRERC2798157 - ULUNDI VIA KWACEZA TO VRYHEID (LONG DISTANCE) 12.24

FROM ULUNDI-PLAZA TAXI RANK TURN RIGHT TO JOIN PRINCESS MAGOGO STREET AND TURN RIGHT TO JOIN KING DINIZULU HIGHWAY PROCEED TO JOIN P522, PROCEED TO MADAKA RESERVE LOADING AND OFF LOADING ALONG THE ROAD, PROCEED TO NDINDE RESERVE LOADING AND OFF LOADING ALONG THE ROAD, PROCEED TO MAME RESERVE, LOADING AND OFF LOADING ALONG THE ROAD PROCEED WITH P522\ R66 AND TURN LOADING ALONG THE HOAD, PROCEED TO MAME RESERVE, LOADING AND OFF LOADING ALONG THE HOAD PROCEED WITH PS221 466 AND TURN LEFT TO KWA-CEZA PROCEED TO PHANGODE RESERVE, LOADING AND OFF LOADING ALONG THE ROAD, PROCEED TO EZIMFABENI RESERVE, LOADING AND OFF LOADING ALONG THE ROAD, PROCEED TO DAMBA RESERVE LOADING ALONG THE ROAD, PROCEED TO DAMBA RESERVE LOADING AND OFF LOADING ALONG THE ROAD, PROCEED TO NHLONGA RESERVE LOADING AND OFF LOADING ALONG THE ROAD, PROCEED TO KWA-BRUSH RESERVE LOADING AND OFF LOADING AND TURN BACK TO KWADUVELA USING THE SAME ROUTE.

12.25



REGION: ALL

12.26 KZPRERC2798304 - ULUNDI TO DUNDEE (LONG DISTANCE)
FROM ULUNDI TAXI RANK TURN RIGHT TO JOIN PRINCESS MAGOGO AND TURN LEFT TO JOIN KING DINIZULU HIGHWAY JOIN R66, PROCEED TO
ULUNDI19 AND TURN RIGHT TO JOIN R34 PROCEED AND TURN LEFT TO JOIN R33, TURN LEFT AND PROCEED WITH R33 TO DUNDEE AND TURN RIGHT
TAXI RANK. OFFLOAD AND LOAD PASSENGERS BACK TO ULUNDI USING THE SAME ROUTE.

12.27 KZPRERC2798353 - ULUNDI TO NEWCASTLE (LONG DISTANCE)
FROM ULUNDI PLAZA TAXI RANK TURN RIGHT TO JOIN PRINCESS MAGOGO TURN LEFT TO JOIN KING DINUZULU HIGHWAY JOIN R66 TURN RIGHT TO
JOIN R34 PROCEED AND TURN LEFT TO JOIN R 33 AND TURN LEFT PROCEED AND TURN RIGHT AT BLOOD RIVER INTERSECTION, PROCEED TURN
LEFT TO JOIN P483 TURN LEFT TO JOIN N11 TURN RIGHT TO JOIN ALLEN STREET JOIN MURCHISON STREET AND TURN TO NEWCASTLE TAXI RANK
USING VOORTREKKER STREET DROP PASSENGERS, PICK UP PASSENGERS AND RETURN TO ULUNDI USING THE SAME ROUTE.

12.28 KZPRERC2798402 - ULUNDI TO LADYSMITH (LONG DISTANCE)
FROM ULUNDI TAXI RANK TURN RIGHT TO JOIN PRINCESS MAGOGO STREET, TURN LEFT TO JOIN KING DINUZULU HIGHWAY, PROCEED TO ULUNDI
19 TURN RIGHT TO JOIN R34, PROCEED TO R33, PROCEED TO DUNDEE PROCEED TO R602, PROCEED TO N11 BECOMING NEWCASTLE ROAD,
PROCEED TO LADYSMITH TAXI RANK ON QUEEN STREET OFF LOADING AND LOADING AND BACK TO ULUNDI USING THE SAME ROUTE.

12.29 KZPRERC2798206 - ULUNDI VIA KWADUVELA TO JOHANNESBURG (LONG DISTANCE)
FROM ULUNDI TAXI RANK TURN RIGHT TO JOHANNESBURG (LONG DISTANCE)
FROM ULUNDI TAXI RANK TURN RIGHT TO JOHANNESBURG (LONG DISTANCE)
FROM ULUNDI TAXI RANK TURN RIGHT TO JOHANNESBURG (LONG DISTANCE)
FROM ULUNDI TAXI RANK TURN RIGHT TO JOHANNESBURG (LONG DISTANCE)
PROCEED TO PHANGODE RESERVE, PROCEED TO MABARESERVE, PROCEED TO MADAKA RESERVE, PROCEED TO MADAKA RESERVE, PROCEED TO MADAKA RESERVE PROCEED TO NHLONGA RESERVE, PROCEED TO MADAKA RESERVE
PROCEED TO THULASIZWE/CEZA HOSPITAL, PROCEED TO MONGA RESERVE, PROCEED TO KWADUVELA LOADING PROCEED TO PARK, TURN
RIGHT TO JOIN R34, AND TURN RIGHT TOWARDS VRYHEID, AND TURN LEFT TO JOIN R



LGKZNG33-2022-NOV

1)	Application Number: APP0142991	2)	Gazette Number: LGKZNG33-2022-NOV
3)	Applicant: JS SHABALALA ID NO. 6611065528083 Association: MAHLABATHINI-ULUNDI TRANS. ASSOCIATION	4)	Applicant Address: P O BOX 650 MAHLABATHINI 3865
5)	Existing Licence Holder: NOT APPLICABLE ID NO. NOT APPLICABLE	6)	Existing Licence Holder Address: NOT APPLICABLE
7)	Type of application: ADD AUTHORISATIONS/ROUTES	8)	Operating Licence Number: LGKZN0803000481
9)	Vehicle Type: MINIBUS	10)	1 X 15 (SEATED) + 0 (STANDING)
11)	Region: ZULULAND		
12.1	KZPRERC2797030 - ULUNDI TO MABEDLANA (LOCAL) FROM ULUNDI PLAZA TAXI RANK TURN RIGHT TO JOIN PRINCESS MAGOGG GUMEDE STREET WHICH BECOMES UNKHULUTSHANE STREET AND TURN LOADING AND OFFLOADING ALONG THE ROAD, TURN RIGHT ON THE RESE OFFLOADING ALONG THE ROAD AND TURN BACK TO ULUNDI PLAZA TAXI F	TO JOIN ERVOIR T	P734 ROAD TO NDLOVANE HIGH SCHOOL ROAD.GO STRAIGHT, ANKS TOWARDS MHLAHLANE RESERVE LOADING AND
12.2	KZPRERC2797079 - ULUNDI TO MKHAZANA (LOCAL) FROM ULUNDI PLAZA TAXI RANK TURN RIGHT TO JOIN PRINCESS MAGOGO LOADING ALONG THE ROAD STRAIGHT AND PASS MAQHINGA HIGH SCHOO BACK TOWARDS WHITE UMFOLOZI BRIDGE TOWARDS KWAMJIBHA RESER ROUTE.	DL TURN I	RIGHT TOWARDS GODLUMKHONTO PRIMARY SCHOOL AND TURN
12.3	KZPRERC2797128 - ULUNDI TO UNIT A (LOCAL) FROM ULUNDI PLAZA TAXI RANK TURN RIGHT TO JOIN PRINCESS MAGOGO MNYAMANA ROAD TURN LEFT TO JOIN MFOLOZI STREET AND TURN BACK		
12.4	KZPRERC2797177 - ULUNDI TO UNIT C & D (LOCAL) FROM ULUNDI PLAZA TAXI RANK TURN RIGHT TO JOIN PRINCESS MAGOGO PASS UNIT C LOADING AND OFF LOADING ALONG THE ROAD PASS, PRINCI SECTION D AND TURN LEFT TO JOIN DR. DENNIS MADIDE STREET PROCEE THE ROAD TURN RIGHT TO JON F.T MDLALOSE STREET LOADING AND OFF USING THE SAME ROUTE.	E DABULA	AMANZI SCHOOL TURN RIGHT TO JOIN KING SHAKA STREET TO EMTHONJANENI STREET LOADING AND OFF LOADING ALONG
12.5	KZPRERC2797226 - ULUNDI TO MASHONA (LOCAL) FROM ULUNDI PLAZA TAXI RANK TURN RIGHT TO JOIN PRINCESS MAGOGG LOADING ALONG THE ROAD, PASS MAHLABATHINI PRIMARY SCHOOL TURI PROCEED TO ST. FRANCIS HOSPITAL AND TURN BACK TO ULUNDI PLAZA T	N RIGHT	TO JOIN P702 LOADING AND OFF LOADING ALONG THE ROAD
12.6	KZPRERC2797275 - ULUNDI TO NKONJENI (LOCAL) FROM ULUNDI PLAZA TAXI RANK TURN RIGHT TO JOIN PRINCESS MAGOGO JOIN P244/MAYIWANE-MASHONA JUNCTION TURN RIGHT WITH D1721 TO N PROCEED TO KWAPHINDANGENE RESERVE LOADING AND OFF LOADING A LOADING ALONG THE ROAD, PROCEED WITH D1717 TO VEZUNYAWO AND RANK USING THE SAME ROUTE.	KONJENI ALONG TH	HOSPITAL LOADING AND OFF LOADING ALONG THE ROAD HE ROAD, PROCEED TO KWANGILAZI STORE LOADING AND OFF
12.7	KZPRERC2797324 - ULUNDI TO NHLAZATSHE (LOCAL) FROM ULUNDI PLAZA TAXI RANK TURN RIGHT TO JOIN PRINCESS MAGOGG LEFT WITH P244 PROCEED TO MHLAHLANE RESERVE LOADING AND OFF L NHLAZATSHE RESERVE LOADING AND OFF LOADING ALONG THE ROAD AN	OADING A	ALONG THE ROAD, PASS THWASANE HIGH SCHOOL PROCEED TO
12.8	KZPRERC2797373 - ULUNDI TO XOLO \ LOMO (LOCAL) FROM ULUNDI PLAZA TAXI RANK TURN RIGHT TO JOIN PRINCESS MAGOGG RIGHT TO JOIN P702 PROCEED AND PASS MASHONA, PASS ST FRANSIS, P ROAD AND PROCEED TO XOLO LOADING AND OFF LOADING ALONG THE F ALONG THE ROAD AND TURN LEFT TO XASANA RESERVE LOADING AND O LOMO RESERVE LOADING AND OFF LOADING ALONG THE ROAD ,PROCEEI PROCEED WITH P702 AND PASS LOMO CLINIC LOADING AND OFF LOADING WITHP702 LOADING AND OFF LOADING ALONG THE ROAD AND TURN BAC	ASS KWA ROAD PR FF LOADI D TO ISIP ALONG	NUTHELA RESERVE, LOADING AND OFF LOADING ALONG THE OCEED TO ISPHIVA RESERVELLOMO LOADING AND OFF LOADING ING ALONG THE ROAD.AND TURN BACK TO P702 PROCEED TO HIVA RESERVE LOADING AND OFF LOADING ALONG THE ROAD THE ROAD AND PASS MTHUNZIWOXOLO SCHOOL PROCEED
12.9	KZPRERC2797422 - ULUNDI TO NTANDAKUWELA (LOCAL). FROM ULUNDI PLAZA TAXI RANK TURN RIGHT TO JOIN PRINCESS MAGOG RIGHT TO JOIN P702 AND PROCEED TO NTANDAKUWELA RESERVE LOADIN RESERVE LOADING AND OFF LOADING ALONG THE ROAD, PROCEED TO S. ALONG THE ROAD AND TURN BACK TO ULUNDI –PLAZA TAXI RANK USING	ng and c Angoyai	OFF LOADING ALONG THE ROAD, PROCEED TO MANEKWANE NE RESERVE LOADING AND OFF LOADING AND OFF LOADING
12.10	KZPRERC2797471 - ULUNDI TO WELA (LOCAL) FROM ULUNDI-PLAZA TAXI RANK TURN RIGHT TO JOIN PRINCESS MAGOO(WITH P702 AND TURN RIGHT TO WELA RESERVE LOADING AND OFF LOADI WITH SAME ROUTE TO ULUNDI-PLAZA TAXI RANK.		
12.11	KZPRERC2797520 - ULUNDI TO ZONDELA (LOCAL) FROM ULUNDI – PLAZA TAXI RANK TURN LEFT TO JOIN PRINCESS MAGOGO JOIN KING MPANDE STREET, PASS KING MAGEBA PUBLIC SCHOOL AND BA		
12.12	KZPRERC2797569 - ULUNDI TO THOKOZA (LOCAL) FROM ULUNDI – PLAZA TAXI RANK TURN RIGHT TO JOIN PRINCESS MAGO(KING CETSHWAYO HIGHWAYP700 TURN RIGHT TOWARDS THENGISANGA' LOADING ALONG THE ROAD PROCEED TO THOKOZA RESERVE AND RETUR	YE PRIMA	RY SCHOOL AND PASS THOKOZA STORE LOADING AND OFF
12.13	KZPRERC2797618 - ULUNDI TO EZIHLABENI (LOCAL) FROM ULUNDI-PLAZA TAXI RANK TURN RIGHT TO JOIN PRINCESS MAGOGO JOIN KING CETSHWAYON-700 PASS ONDINI MUSEUM TURN LEFT TO NDAYI ULUNDI PLAZA TAXI RANK WITH SAME ROUTE.		



LGKZNG33-2022-NOV

REGION: ALL

12.14

KZPRERC2797667 - ULUNDI TO NHLUNGWANE (LOCAL)
FROM ULUNDI - PLAZA TAXI RANK TURN RIGHT TO JOIN PRINCESS MAGOGO AND TURN LEFT TO JOIN KING CETSHWAYO HIGHWAY \P700 PASS
NQUNQE PRIMARY SCHOOL, PASS MLABA TRIBAL AUTHORITY SCHOOL, TURN LEFT TO NTILINGWE RESERVE LOADING AND OFF LOADING ALONG
THE ROAD AND TURN BACK TO P700 TURN LEFT TO KWATHUTHU, PROCEED TO NKONJANE LOADING AND OFF LOADING ALONG THE ROAD, AND
TURN BACK TO P700, TURN LEFT TO NTABANKULU RESERVE LOADING AND OFF LOADING ALONG THE ROAD. TURN BACK TO P700 PROCEED TO
DINDI RESERVE WITH P700 LOADING AND OFF LOADING ALONG THE ROAD, TURN RIGHT WITH D1702 TO NJOMELWANE RESERVE LOADING AND OFF
LOADING ALONG THE ROAD AND TURN BACK TO P700 PROCEED AND PASS NHLUNGWANE HIGH SCHOOL TURN LEFT TO ZILULWANE RESERVE
LOADING ALONG THE ROAD AND BACK TO P700 PROCEED AND TURN RIGHT WITH D1733 TO NOULWANE RESERVE LOADING AND OFF
LOADING ALONG THE ROAD AND BACK TO P700 PROCEED AND TURN LEFT WITH HLUSHWANA PRIMARY SCHOOL TO BHEKIMBAZO RESERVE AND
BACK TO ULUNDI-PLAZA TAXI RANK USING THE SAME ROUTE. BACK TO ULUNDI-PLAZA TAXI RANK USING THE SAME ROUTE

12.15 KZPRERC2797716 - ULUNDI TO OKHUKHO (LOCAL)

FROM ULUNDI PLAZA TAXI RANK TURN RIGHT TO JOIN PRINCESS MAGOGO STREET, AND TURN LEFT TO JOIN KING DINIZULU HIGHWAY AND TURN LEFT TO KING CETSHWAYO\P700 PASS MGABABA RESERVE LOADING AND OFF LOADING ALONG THE ROAD PROCEED TO OKHUKHO MINE AND TURN BACK TO ULUNDI PLAZA TAXI RANK USING THE SAME ROUTE.

12.16

KZPRERC2797765 - ULUNDI TO DUMANENI (LOCAL) FROM ULUNDI PLAZA TAXI RANK TURN RIGHT TO JOIN PRINCESS MAGOGO STREET AND TURN LEFT TO KING CETSHWAYO\P700 AND TURN RIGHT TO DUMANENI RESERVE LOADING AND OFF LOADING ALONG THE ROAD PASS TSHENILOLWAZI SCHOOL PROCEED TO DUMANENI AND PASS KWAMAYISE STORE AND PROCEED TO EKUJULENI SCHOOL AND TURN BACK TO ULUNDI-PLAZA TAXI RANK USING THE SAME ROUTE

12.17 KZPRERC2797814 - ULUNDI TO HLOPHEKHULU (LOCAL)

FROM ULUNDI-PLAZA TAXI RANK TURN RIGHT TO PRINCESS MAGOGO STREET AND TURN LEFT TO KING DINIZULU HIGHWAY AND TURN LEFT TO KING CETSHWAYO AND TURN LEFT WITH D1700 PROCEED TO HLOPHEKHULU TURN RIGHT TO D1715 PASS KWAGIJIMA STORE AND TURN BACK AND TURN BACK AND TURN BACK AT HLOPHEKHULU RESERVE AND TURN BACK TO ULUNDI-PLAZA TAXI RANK USING THE SAME ROUTE.

12.18

KZPRERC2797863 - ULUNDI TO KWACEZA (LOCAL)
FROM ULUNDI PLAZA TAXI RANK ASSOCIATION TURN RIGHT TO JOIN PRINCESS MAGOGO STREET AND TURN RIGHT TO JOIN KING DINUZULU
HIGHWAY PROCEED TO JOIN P522,PROCEED TO MADAKA RESERVE LOADING AND OFF LOADING ALONG THE ROAD, PROCEED TO NDINDE RESERVE
LOADING AND OFF LOADING ALONG THE ROAD, PROCEED TO MAME RESERVE, LOADING AND OFF LOADING ALONG THE ROAD PROCEED WITH
P52/R66 AND TURN LEFT WITH P487 TO KWACEZA PROCEED TO PHANGODE RESERVE LOADING AND OFF LOADIND ALONG THE ROAD, PROCEED
TO EZIMFABENI RESERVE LOADING AND OFF LOADING ALONG THE ROAD, PROCEED ROAD, PROCEED TO DAMBA RESERVE LOADING AND OFF LOADING ALONG THE ROAD, PROCEED TO MILONGA RESERVE LOADING AND OFF LOADING AND HOSPITAL AND TURN BACK TO CEZA HOSPITAL, PROCEED TO MPHONGOZINI SCHOOL LOADING AND OFF LOADING ALONG THE ROAD AND BACK TO ULUNDI PLAZA TAXI RANK USING THE SAME ROUTE.

12.19

KZPRERC2797912 - ULUNDI TO ISITETEMUN IDLEBE (LOCAL)
FROM ULUNDI-TAXI RANK AND TURN RIGHT TO JOIN PRINCESS MAGOGO STREET AND TURN RIGHT TO JOIN KING DINIZULU HIGHWAY AND TURN
LEFT TO JOIN P244 AND PROCEED PASS NKONJENI AREA, AND PROCEED TO MHLAHLANE RESERVE AND TURN RIGHT TO JOIN P704 PROCEED TO
KWAMAHLEZA RESERVE AND TURN RIGHT TO JOIN 2292, PROCEED TO GOQO RESERVE, PROCEED TO KWANGENETSHENI RESERVE AND TURN BACK
TO JOIN P704, PROCEED AND PASS IDLEBE STORE AND TURN RIGHT TO D1718, PASS IDLEBE SCHOOL AND TURN RIGHT WITH 2293 PROCEED TO
OGODWENI RESERVE PROCEED TO D1718 AND TURN RIGHT WITH P704 PASS MWELASE PRIMARY SCHOOL PROCEED TO MLOVU RESERVE AND
TURN BACK WITH P704 AND TURN RIGHT WITH D1719 TO ISITETEMU RESERVE LOADING AND OFF LOADING ALONG THE ROAD AND TURN BACK TO
ULUNDI -PLAZA TAXI RANK USING THE SAME ROUTE.

12.20 KZPRERC2797961 - ULUNDI TO OSUTHU (LOCAL)

TO FROM ULUNDI PLAZA TAXI RANK TURN RIGHT TO JOIN PRINCESS MAGOGO STREET AND TURN RIGHT TO JOIN KING DINIZULU HIGHWAY PROCEED TO P522 PASS NDINDE RESERVE PROCEED PASS KWAMAME TURN LEFT WITH D1820 TO OSUTU RESERVE LOADING AND OFF LOADING ALONG THE ROAD PROCEED PASS SONKESHANA PRIMARY SCHOOL LOADING AND OFF LOADING ALONG THE ROAD ,PROCEED AND PASS OSUTHU SCHOOL LOADING AND OFF LOADING ALONG THE ROAD PROCEED AND PASS QUEEN KAMSWELI SCHOOL LOADING AND OFF LOADING ALONG THE ROAD AND PROCEED TO OSUTHU TAXI RANK LOADING AND OFF LOADING ALONG THE ROAD AND TURN BACK TO ULUNDI PLAZA TAXI RANK USING THE SAME ROUTE

12.21

KZPRERC2798010 - ULUNDI TO ESIGODIPHOLA (LOCAL)
FROM ULUNDI PLAZA TAXI RANK AND TURN RIGHT TO JOIN PRINCESS MAGOGO STREET AND TURN LEFT TO JOIN KING DINIZULU HIGHWAY AND
TURN RIGHT TO JOIN R34 LOADING AND OFF LOADING ALONG THE ROAD PROCEED AND PASS MAKHOSINI RESERVE AND TURN RIGHT TO
LANDULWAZI PRIMARY SCHOOL AND PROCEED TO ESIGODIPHOLA RESERVE LOADING AND OFF LOADING ALONG THE ROAD, PROCEED AND PASS
LANDULWAZI PRIMARY SCHOOL LOADING AND OFF LOADING ALONG THE ROAD AND TURN BACK TO ULUNDI PLAZA TAXI RANK USING THE SAME ROUTE DETAILED

KZPRERC2798059 - ULUNDI TO DENNY DALTON (LOCAL) FROM ULUNDI PLAZA TAXI RANK AND TURN RIGHT TO JOIN PRINCESS MAGOGO STREET AND TURN LEFT TO JOIN KING DINIZULU HIGHWAY PROCEED TO ULUNDI 19 WITH P52 AND TURN HIGHT TO JOIN PHINCESS MAGGIGS STREET AND TURN LEFT TO JOIN KING DINIZULU HIGHWAY
PROCEED TO ULUNDI 19 WITH P52 AND TURN RIGHT TO JOIN R34, PROCEED TO EMAKHOSINI RESERVE LOADING AND OFF LOADING ALLONG THE
PROCEED AND CROSS MAPHOMA BRIDGE PASS MPOFAZANA CRÈCHE PROCEED TO P47 AND TURN RIGHT TO DENNY DALTON PASS MDUMEZWENI
STORE LOADING AND OFF LOADING ALONG THE ROAD PROCEED AND TURN RIGHT WITH PASS BUHLEBELANGA SCHOOL LOADING AND OFF
LOADING ALONG THE ROAD AND TURN LEFT PASS MPUNGAMHLOPHE POLICE STATION LOADING AND OFF LOADING ALONG THE ROAD PASS
PENTECOSTAL CHURCH LOADING AND OFF LOADING ALONG THE ROAD PROCEED WITH D 3142 LOADING AND OFF LOADING ALONG THE ROAD AND TURN LEFT WITH D 3144 PROCEED TO EZIBOMVU RESERVE AND TURN BACK TO ULUNDI-PLAZA TAXI RANK USING THE SAME ROUTE

12.23

KZPRERC2798108 - ULUNDI TO BABANANGO (LOCAL DISTANCE)
FROM ULUNDI – PLAZA TAXI RANK AND TURN RIGHT TO JOIN PRINCESS MAGOGO STREET AND TURN LEFT TO JOIN KING DINIZULU HIGHWAY, AND
PROCEED TO ULUNDI 19 WITH R 66 TO JOIN R34 PASS EMAKHOSINI RESERVE AND TURN LEFT TO BABANANGO RESERVE WITH P432 LOADING AND
OFF LOADING ALONG THE ROAD PROCEED WITH P432 TO BABANAGO PASS KONINGSDAL FARM PROCEED AND CROSS MPEMBENI BRIDGE
PROCEED TO P250,LOADING AND OFF LOADING ALONG THE ROAD TURN RIGHT TO JOIN P48 PROCEED TO BABANANGO LOADING AND OFF LOADING ALONG THE ROAD, PASS BABANANGO VILLAGE PROCEED TO BABANANGO TAXI RANK AND TURN BACK TO ULUNDI -PLAZA TAXI RANK USING THE

KZPRERC2798157 - ULUNDI VIA KWACEZA TO VRYHEID (LONG DISTANCE) 12.24

FROM ULUNDI-PLAZA TAXI RANK TURN RIGHT TO JOIN PRINCESS MAGOGO STREET AND TURN RIGHT TO JOIN KING DINIZULU HIGHWAY PROCEED TO JOIN P522, PROCEED TO MADAKA RESERVE LOADING AND OFF LOADING ALONG THE ROAD, PROCEED TO NDINDE RESERVE LOADING AND OFF LOADING ALONG THE ROAD, PROCEED TO MAME RESERVE, LOADING AND OFF LOADING ALONG THE ROAD PROCEED WITH P522\ R66 AND TURN LOADING ALONG THE HOAD, PROCEED TO MAME RESERVE, LOADING AND OFF LOADING ALONG THE HOAD PROCEED WITH PS221 466 AND TURN LEFT TO KWA-CEZA PROCEED TO PHANGODE RESERVE, LOADING AND OFF LOADING ALONG THE ROAD, PROCEED TO EZIMFABENI RESERVE, LOADING AND OFF LOADING ALONG THE ROAD, PROCEED TO DAMBA RESERVE LOADING ALONG THE ROAD, PROCEED TO DAMBA RESERVE LOADING AND OFF LOADING ALONG THE ROAD, PROCEED TO NHLONGA RESERVE LOADING AND OFF LOADING ALONG THE ROAD, PROCEED TO KWA-BRUSH RESERVE LOADING AND OFF LOADING AND TURN BACK TO KWADUVELA USING THE SAME ROUTE.

12.25



LGKZNG33-2022-NOV

REGION: ALL

KZPRERC2798304 - ULUNDI TO DUNDEE (LONG DISTANCE)
 FROM ULUNDI TAXI RANK TURN RIGHT TO JOIN PRINCESS MAGOGO AND TURN LEFT TO JOIN KING DINIZULU HIGHWAY JOIN R66, PROCEED TO ULUNDI19 AND TURN RIGHT TO JOIN R34 PROCEED AND TURN LEFT TO JOIN R33, TURN LEFT AND PROCEED WITH R33 TO DUNDEE AND TURN RIGHT TAXI RANK. OFFLOAD AND LOAD PASSENGERS BACK TO ULUNDI USING THE SAME ROUTE.

12.27

KZPRERC2798353 - ULUNDI TO NEWCASTLE (LONG DISTANCE)
FROM ULUNDI PLAZA TAXI RANK TURN RIGHT TO JOIN PRINCESS MAGOGO TURN LEFT TO JOIN KING DINUZULU HIGHWAY JOIN R66 TURN RIGHT TO JOIN R34 PROCEED AND TURN LEFT TO JOIN R35 AND TURN LEFT PROCEED AND TURN RIGHT AT BLOOD RIVER INTERSECTION, PROCEED TURN LEFT TO JOIN P483 TURN LEFT TO JOIN N11 TURN RIGHT TO JOIN ALLEN STREET JOIN MURCHISON STREET AND TURN TO NEWCASTLE TAXI RANK USING VOORTREKKER STREET DROP PASSENGERS, PICK UP PASSENGERS AND RETURN TO ULUNDI USING THE SAME ROUTE.

12.28

KZPRERC2798402 - ULUNDI TO LADYSMITH (LONG DISTANCE)
FROM ULUNDI TAXI RANK TURN RIGHT TO JOIN PRINCESS MAGOGO STREET, TURN LEFT TO JOIN KING DINUZULU HIGHWAY, PROCEED TO ULUNDI 19 TURN RIGHT TO JOIN R34, PROCEED TO R33, PROCEED TO DUNDEE PROCEED TO R602, PROCEED TO N11 BECOMING NEWCASTLE ROAD, PROCEED TO LADYSMITH TAXI RANK ON QUEEN STREET OFF LOADING AND LOADING AND BACK TO ULUNDI USING THE SAME ROUTE.

12.29 KZPRERC2798206 - ULUNDI VIA KWADUVELA TO JOHANNESBURG (LONG DISTANCE)
FROM ULUNDI TAXI RANK TURN RIGHT TO JOIN PRINCESS MAGOGO STREET AND TURN RIGHT TO JOIN KING DINIZULU HIGHWAY AND TURN LEFT TO
JOIN P522 PROCEED TO MADAKA RESERVE, PROCEED TO MAME RESERVE, PROCEED WITH P522/R66 AND TURN LEFT TO P487 TO KWACEZA
PROCEED TO PHANGODE RESERVE, PROCEED TO EZIMFABENI RESERVE, PROCEED TO DLABANE RESERVE PROCEED, TO DAMBA RESERVE
PROCEED TO NHLONGA RESERVE, PROCEED TO KWABRUSH RESERVE, TURN WITH D1722 TO RESERVE, PROCEED TO KWADUVELA RESERVE
PROCEED TO THULASIZWEVCEZA HOSPITAL, PROCEED TO MHONGOZINI SCHOOL PROCEED TO KWADUVELA LOADING PROCEED TO P487, TURN
RIGHT TO JOIN R34, AND TURN RIGHT TOWARDS VRYHEID, AND TURN LEFT TO JOIN R33 TURN RIGHT PROCEED TO JOIN N11 PROCEED TO
VOLKRUST PROCEED TO R23, PROCEED TO N3, PROCEED TO M2 PROCEED TO JOIN RISSIK STREET PROCEED TO PARK CITY RANK, LOADING AND
OFF LOADING ALONG THE ROAD AND TURN BACK TO ULUNDI USING THE SAME ROUTE.



LGKZNG33-2022-NOV

1)	Application Number: APP0142992	2)	Gazette Number: LGKZNG33-2022-NOV
3)	Applicant: JS SHABALALA ID NO. 6611065528083 Association: MAHLABATHINI-ULUNDI TRANS. ASSOCIATION	4)	Applicant Address: P O BOX 650 MAHLABATHINI
	ASSOCIATION THAT IS ASSOCIATION		3865
5)	Existing Licence Holder: NOT APPLICABLE ID NO. NOT APPLICABLE	6)	Existing Licence Holder Address: NOT APPLICABLE
7)	Type of application: ADD AUTHORISATIONS/ROUTES	8)	Operating Licence Number: LGKZN0803000901
9)	Vehicle Type: MINIBUS	10)	1 X 15 (SEATED) + 0 (STANDING)
11)	Region: ZULULAND		
12.1	KZPRERC2797030 - ULUNDI TO MABEDLANA (LOCAL) FROM ULUNDI PLAZA TAXI RANK TURN RIGHT TO JOIN PRINCESS MAGOGO GUMEDE STREET WHICH BECOMES UMKHULUTSHANE STREET AND TURN ' LOADING AND OFFLOADING ALONG THE ROAD, TURN RIGHT ON THE RESEI OFFLOADING ALONG THE ROAD AND TURN BACK TO ULUNDI PLAZA TAXI R.	TO JOIN RVOIR TA	P734 ROAD TO NDLOVANE HIGH SCHOOL ROAD.GO STRAIGHT, ANKS TOWARDS MHLAHLANE RESERVE LOADING AND
12.2	KZPRERC2797079 - ULUNDI TO MKHAZANA (LOCAL) FROM ULUNDI PLAZA TAXI RANK TURN RIGHT TO JOIN PRINCESS MAGOGO LOADING ALONG THE ROAD STRAIGHT AND PASS MAQHINGA HIGH SCHOO BACK TOWARDS WHITE UMFOLOZI BRIDGE TOWARDS KWAMJIBHA RESERV ROUTE.	L TURN I	RIGHT TOWARDS GODLUMKHONTO PRIMARY SCHOOL AND TURN
12.3	KZPRERC2797128 - ULUNDI TO UNIT A (LOCAL) FROM ULUNDI PLAZA TAXI RANK TURN RIGHT TO JOIN PRINCESS MAGOGO MNYAMANA ROAD TURN LEFT TO JOIN MFOLOZI STREET AND TURN BACK T		
12.4	KZPRERC2797177 - ULUNDI TO UNIT C & D (LOCAL) FROM ULUNDI PLAZA TAXI RANK TURN RIGHT TO JOIN PRINCESS MAGOGO PASS UNIT C LOADING AND OFF LOADING ALONG THE ROAD PASS, PRINCE SECTION D AND TURN LEFT TO JOIN DR. DENNIS MADIDE STREET PROCEE THE ROAD TURN RIGHT TO JON F.T MDLALOSE STREET LOADING AND OFF USING THE SAME ROUTE.	DABULA	AMANZI SCHOOL TURN RIGHT TO JOIN KING SHAKA STREET TO EMTHONJANENI STREET LOADING AND OFF LOADING ALONG
12.5	KZPRERC2797226 - ULUNDI TO MASHONA (LOCAL) FROM ULUNDI PLAZA TAXI RANK TURN RIGHT TO JOIN PRINCESS MAGOGO LOADING ALONG THE ROAD, PASS MAHLABATHINI PRIMARY SCHOOL TURN PROCEED TO ST. FRANCIS HOSPITAL AND TURN BACK TO ULUNDI PLAZA T.	RIGHT	TO JOIN P702 LOADING AND OFF LOADING ALONG THE ROAD
12.6	KZPRERC2797275 - ULUNDI TO NKONJENI (LOCAL) FROM ULUNDI PLAZA TAXI RANK TURN RIGHT TO JOIN PRINCESS MAGOGO JOIN P244MAYIWANE-MASHONA JUNCTION TURN RIGHT WITH D1721 TO NK PROCEED TO KWAPHINDANGENE RESERVE LOADING AND OFF LOADING AI LOADING ALONG THE ROAD, PROCEED WITH D1717 TO VEZUNYAWO AND RANK USING THE SAME ROUTE.	CONJENI LONG TH	HOSPITAL LOADING AND OFF LOADING ALONG THE ROAD HE ROAD, PROCEED TO KWANGILAZI STORE LOADING AND OFF
12.7	KZPRERC2797324 - ULUNDI TO NHLAZATSHE (LOCAL) FROM ULUNDI PLAZA TAXI RANK TURN RIGHT TO JOIN PRINCESS MAGOGO LEFT WITH P244 PROCEED TO MHLAHLANE RESERVE LOADING AND OFF LO NHLAZATSHE RESERVE LOADING AND OFF LOADING ALONG THE ROAD AN	DADING	ALONG THE ROAD, PASS THWASANE HIGH SCHOOL PROCEED TO
12.8	KZPRERC2797373 - ULUNDI TO XOLO \ LOMO (LOCAL) FROM ULUNDI PLAZA TAXI RANK TURN RIGHT TO JOIN PRINCESS MAGOGO RIGHT TO JOIN P702 PROCEED AND PASS MASHONA, PASS ST FRANSIS, PA ROAD AND PROCEED TO XOLO LOADING AND OFF LOADING ALONG THE RI ALONG THE ROAD AND TURN LEFT TO XASANA RESERVE LOADING AND OF LOMO RESERVE LOADING AND OFF LOADING ALONG THE ROAD, PROCEED PROCEED WITH P702 AND PASS LOMO CLINIC LOADING AND OFF LOADING WITHP702 LOADING AND OFF LOADING ALONG THE ROAD AND TURN BACK	SS KWA OAD PR F LOADI TO ISIPI ALONG	IVUTHELA RESERVE, LOADING AND OFF LOADING ALONG THE OCEED TO ISPHIVA RESERVELLOMO LOADING AND OFF LOADING NG ALONG THE ROAD.AND TURN BACK TO P702 PROCEED TO HIVA RESERVE LOADING AND OFF LOADING ALONG THE ROAD THE ROAD AND PASS MTHUNZIWOXOLO SCHOOL PROCEED
12.9	KZPRERC2797422 - ULUNDI TO NTANDAKUWELA (LOCAL). FROM ULUNDI PLAZA TAXI RANK TURN RIGHT TO JOIN PRINCESS MAGOGO RIGHT TO JOIN P702 AND PROCEED TO NTANDAKUWELA RESERVE LOADIN RESERVE LOADING AND OFF LOADING ALONG THE ROAD, PROCEED TO SA ALONG THE ROAD AND TURN BACK TO ULUNDI –PLAZA TAXI RANK USING T	g and c Ngoyar	OFF LOADING ALONG THE ROAD, PROCEED TO MANEKWANE NE RESERVE LOADING AND OFF LOADING AND OFF LOADING
12.10	KZPRERC2797471 - ULUNDI TO WELA (LOCAL) FROM ULUNDI-PLAZA TAXI RANK TURN RIGHT TO JOIN PRINCESS MAGOOG WITH P702 AND TURN RIGHT TO WELA RESERVE LOADING AND OFF LOADIN WITH SAME ROUTE TO ULUNDI-PLAZA TAXI RANK.		
12.11	KZPRERC2797520 - ULUNDI TO ZONDELA (LOCAL) FROM ULUNDI – PLAZA TAXI RANK TURN LEFT TO JOIN PRINCESS MAGOGO JOIN KING MPANDE STREET, PASS KING MAGEBA PUBLIC SCHOOL AND BAG		
12.12	KZPRERC2797569 - ULUNDI TO THOKOZA (LOCAL) FROM ULUNDI – PLAZA TAXI RANK TURN RIGHT TO JOIN PRINCESS MAGOG KING CETSHWAYO HIGHWAYVP700 TURN RIGHT TOWARDS THENGISANGAY LOADING ALONG THE ROAD PROCEED TO THOKOZA RESERVE AND RETUR	E PRIMA	RY SCHOOL AND PASS THOKOZA STORE LOADING AND OFF
12.13	KZPRERC2797618 - ULUNDI TO EZIHLABENI (LOCAL) FROM ULUNDI-PLAZA TAXI RANK TURN RIGHT TO JOIN PRINCESS MAGOGO JOIN KING CETSHWAYO\P700 PASS ONDINI MUSEUM TURN LEFT TO NDAYIN ULUNDI PLAZA TAXI RANK WITH SAME ROUTE.		



LGKZNG33-2022-NOV

REGION: ALL

KZPRERC2797667 - ULUNDI TO NHLUNGWANE (LOCAL)
FROM ULUNDI - PLAZA TAXI RANK TURN RIGHT TO JOIN PRINCESS MAGOGO AND TURN LEFT TO JOIN KING CETSHWAYO HIGHWAY \P700 PASS
NQUNQE PRIMARY SCHOOL, PASS MLABA TRIBAL AUTHORITY SCHOOL, TURN LEFT TO NTILINGWE RESERVE LOADING AND OFF LOADING ALONG
THE ROAD AND TURN BACK TO P700 TURN LEFT TO KWATHUTHU, PROCEED TO NKONJANE LOADING AND OFF LOADING ALONG THE ROAD, AND
TURN BACK TO P700, TURN LEFT TO NTABANKULU RESERVE LOADING AND OFF LOADING ALONG THE ROAD. TURN BACK TO P700 PROCEED TO
DINDI RESERVE WITH P700 LOADING AND OFF LOADING ALONG THE ROAD ,TURN RIGHT WITH D1702 TO NJOMELWANE RESERVE LOADING AND OFF
LOADING ALONG THE ROAD AND TURN BACK TO P700 PROCEED AND PASS NHLUNGWANE HIGH SCHOOL TURN LEFT TO ZILULWANE RESERVE
LOADING ALONG THE ROAD AND BACK TO P700 PROCEED AND TURN RIGHT WITH D1733 TO NOULWANE RESERVE LOADING AND OFF
LOADING ALONG THE ROAD AND BACK TO P700 PROCEED AND TURN LEFT WITH HLUSHWANA PRIMARY SCHOOL TO BHEKIMBAZO RESERVE AND
BACK TO ULUNDI-PLAZA TAXI RANK USING THE SAME ROUTE. 12.14

12.15 KZPRERC2797716 - ULUNDI TO OKHUKHO (LOCAL)

BACK TO ULUNDI-PLAZA TAXI RANK USING THE SAME ROUTE

FROM ULUNDI PLAZA TAXI RANK TURN RIGHT TO JOIN PRINCESS MAGOGO STREET, AND TURN LEFT TO JOIN KING DINIZULU HIGHWAY AND TURN LEFT TO KING CETSHWAYO\P700 PASS MGABABA RESERVE LOADING AND OFF LOADING ALONG THE ROAD PROCEED TO OKHUKHO MINE AND TURN BACK TO ULUNDI PLAZA TAXI RANK USING THE SAME ROUTE.

12.16

KZPRERC2797765 - ULUNDI TO DUMANENI (LOCAL) FROM ULUNDI PLAZA TAXI RANK TURN RIGHT TO JOIN PRINCESS MAGOGO STREET AND TURN LEFT TO KING CETSHWAYO\P700 AND TURN RIGHT TO DUMANENI RESERVE LOADING AND OFF LOADING ALONG THE ROAD PASS TSHENILOLWAZI SCHOOL PROCEED TO DUMANENI AND PASS KWAMAYISE STORE AND PROCEED TO EKUJULENI SCHOOL AND TURN BACK TO ULUNDI-PLAZA TAXI RANK USING THE SAME ROUTE

KZPRERC2797814 - ULUNDI TO HLOPHEKHULU (LOCAL) 12.17

FROM ULUNDI-PLAZA TAXI RANK TURN RIGHT TO PRINCESS MAGOGO STREET AND TURN LEFT TO KING DINIZULU HIGHWAY AND TURN LEFT TO KING CETSHWAYO AND TURN LEFT WITH D1700 PROCEED TO HLOPHEKHULU TURN RIGHT TO D1715 PASS KWAGIJIMA STORE AND TURN BACK AND TURN BACK AND TURN BACK AT HLOPHEKHULU RESERVE AND TURN BACK TO ULUNDI-PLAZA TAXI RANK USING THE SAME ROUTE.

12.18

KZPRERC2797863 - ULUNDI TO KWACEZA (LOCAL)
FROM ULUNDI PLAZA TAXI RANK ASSOCIATION TURN RIGHT TO JOIN PRINCESS MAGOGO STREET AND TURN RIGHT TO JOIN KING DINUZULU
HIGHWAY PROCEED TO JOIN P522,PROCEED TO MADAKA RESERVE LOADING AND OFF LOADING ALONG THE ROAD, PROCEED TO NDINDE RESERVE
LOADING AND OFF LOADING ALONG THE ROAD, PROCEED TO MAME RESERVE, LOADING AND OFF LOADING ALONG THE ROAD PROCEED WITH
P52/R66 AND TURN LEFT WITH P487 TO KWACEZA PROCEED TO PHANGODE RESERVE LOADING AND OFF LOADIND ALONG THE ROAD, PROCEED
TO EZIMFABENI RESERVE LOADING AND OFF LOADING ALONG THE ROAD, PROCEED ROAD, PROCEED TO DAMBA RESERVE LOADING AND OFF LOADING ALONG THE ROAD, PROCEED TO MILONGA RESERVE LOADING AND OFF LOADING AND HOSPITAL AND TURN BACK TO CEZA HOSPITAL, PROCEED TO MPHONGOZINI SCHOOL LOADING AND OFF LOADING ALONG THE ROAD AND BACK TO ULUNDI PLAZA TAXI RANK USING THE SAME ROUTE.

12.19

KZPRERC2797912 - ULUNDI TO ISITETEMUN IDLEBE (LOCAL)
FROM ULUNDI-TAXI RANK AND TURN RIGHT TO JOIN PRINCESS MAGOGO STREET AND TURN RIGHT TO JOIN KING DINIZULU HIGHWAY AND TURN
LEFT TO JOIN P244 AND PROCEED PASS NKONJENI AREA, AND PROCEED TO MHLAHLANE RESERVE AND TURN RIGHT TO JOIN P704 PROCEED TO
KWAMAHLEZA RESERVE AND TURN RIGHT TO JOIN 2292, PROCEED TO GOQO RESERVE, PROCEED TO KWANGENETSHENI RESERVE AND TURN BACK
TO JOIN P704, PROCEED AND PASS IDLEBE STORE AND TURN RIGHT TO D1718, PASS IDLEBE SCHOOL AND TURN RIGHT WITH 2293 PROCEED TO
OGODWENI RESERVE PROCEED TO D1718 AND TURN RIGHT WITH P704 PASS MWELASE PRIMARY SCHOOL PROCEED TO MLOVU RESERVE AND
TURN BACK WITH P704 AND TURN RIGHT WITH D1719 TO ISITETEMU RESERVE LOADING AND OFF LOADING ALONG THE ROAD AND TURN BACK TO
ULUNDI -PLAZA TAXI RANK USING THE SAME ROUTE.

12.20 KZPRERC2797961 - ULUNDI TO OSUTHU (LOCAL)

TO FROM ULUNDI PLAZA TAXI RANK TURN RIGHT TO JOIN PRINCESS MAGOGO STREET AND TURN RIGHT TO JOIN KING DINIZULU HIGHWAY PROCEED TO P522 PASS NDINDE RESERVE PROCEED PASS KWAMAME TURN LEFT WITH D1820 TO OSUTU RESERVE LOADING AND OFF LOADING ALONG THE ROAD PROCEED PASS SONKESHANA PRIMARY SCHOOL LOADING AND OFF LOADING ALONG THE ROAD ,PROCEED AND PASS OSUTHU SCHOOL LOADING AND OFF LOADING ALONG THE ROAD PROCEED AND PASS QUEEN KAMSWELI SCHOOL LOADING AND OFF LOADING ALONG THE ROAD AND PROCEED TO OSUTHU TAXI RANK LOADING AND OFF LOADING ALONG THE ROAD AND TURN BACK TO ULUNDI PLAZA TAXI RANK USING THE SAME ROUTE

12.21

KZPRERC2798010 - ULUNDI TO ESIGODIPHOLA (LOCAL)
FROM ULUNDI PLAZA TAXI RANK AND TURN RIGHT TO JOIN PRINCESS MAGOGO STREET AND TURN LEFT TO JOIN KING DINIZULU HIGHWAY AND
TURN RIGHT TO JOIN R34 LOADING AND OFF LOADING ALONG THE ROAD PROCEED AND PASS MAKHOSINI RESERVE AND TURN RIGHT TO
LANDULWAZI PRIMARY SCHOOL AND PROCEED TO ESIGODIPHOLA RESERVE LOADING AND OFF LOADING ALONG THE ROAD, PROCEED AND PASS
LANDULWAZI PRIMARY SCHOOL LOADING AND OFF LOADING ALONG THE ROAD AND TURN BACK TO ULUNDI PLAZA TAXI RANK USING THE SAME ROUTE DETAILED

KZPRERC2798059 - ULUNDI TO DENNY DALTON (LOCAL) FROM ULUNDI PLAZA TAXI RANK AND TURN RIGHT TO JOIN PRINCESS MAGOGO STREET AND TURN LEFT TO JOIN KING DINIZULU HIGHWAY PROCEED TO ULUNDI 19 WITH P52 AND TURN HIGHT TO JOIN PHINCESS MAGGIGS STREET AND TURN LEFT TO JOIN KING DINIZULU HIGHWAY
PROCEED TO ULUNDI 19 WITH P52 AND TURN RIGHT TO JOIN R34, PROCEED TO EMAKHOSINI RESERVE LOADING AND OFF LOADING ALLONG THE
PROCEED AND CROSS MAPHOMA BRIDGE PASS MPOFAZANA CRÈCHE PROCEED TO P47 AND TURN RIGHT TO DENNY DALTON PASS MDUMEZWENI
STORE LOADING AND OFF LOADING ALONG THE ROAD PROCEED AND TURN RIGHT WITH PASS BUHLEBELANGA SCHOOL LOADING AND OFF
LOADING ALONG THE ROAD AND TURN LEFT PASS MPUNGAMHLOPHE POLICE STATION LOADING AND OFF LOADING ALONG THE ROAD PASS
PENTECOSTAL CHURCH LOADING AND OFF LOADING ALONG THE ROAD PROCEED WITH D 3142 LOADING AND OFF LOADING ALONG THE ROAD AND TURN LEFT WITH D 3144 PROCEED TO EZIBOMVU RESERVE AND TURN BACK TO ULUNDI-PLAZA TAXI RANK USING THE SAME ROUTE

12.23

KZPRERC2798108 - ULUNDI TO BABANANGO (LOCAL DISTANCE)
FROM ULUNDI – PLAZA TAXI RANK AND TURN RIGHT TO JOIN PRINCESS MAGOGO STREET AND TURN LEFT TO JOIN KING DINIZULU HIGHWAY, AND
PROCEED TO ULUNDI 19 WITH R 66 TO JOIN R34 PASS EMAKHOSINI RESERVE AND TURN LEFT TO BABANANGO RESERVE WITH P432 LOADING AND
OFF LOADING ALONG THE ROAD PROCEED WITH P432 TO BABANAGO PASS KONINGSDAL FARM PROCEED AND CROSS MPEMBENI BRIDGE
PROCEED TO P250,LOADING AND OFF LOADING ALONG THE ROAD TURN RIGHT TO JOIN P48 PROCEED TO BABANANGO LOADING AND OFF LOADING ALONG THE ROAD, PASS BABANANGO VILLAGE PROCEED TO BABANANGO TAXI RANK AND TURN BACK TO ULUNDI -PLAZA TAXI RANK USING THE

KZPRERC2798157 - ULUNDI VIA KWACEZA TO VRYHEID (LONG DISTANCE) 12.24

FROM ULUNDI-PLAZA TAXI RANK TURN RIGHT TO JOIN PRINCESS MAGOGO STREET AND TURN RIGHT TO JOIN KING DINIZULU HIGHWAY PROCEED TO JOIN P522, PROCEED TO MADAKA RESERVE LOADING AND OFF LOADING ALONG THE ROAD, PROCEED TO NDINDE RESERVE LOADING AND OFF LOADING ALONG THE ROAD, PROCEED TO MAME RESERVE, LOADING AND OFF LOADING ALONG THE ROAD PROCEED WITH P522\ R66 AND TURN LOADING ALONG THE HOAD, PROCEED TO MAME RESERVE, LOADING AND OFF LOADING ALONG THE HOAD PROCEED WITH PS221 466 AND TURN LEFT TO KWA-CEZA PROCEED TO PHANGODE RESERVE, LOADING AND OFF LOADING ALONG THE ROAD, PROCEED TO EZIMFABENI RESERVE, LOADING AND OFF LOADING ALONG THE ROAD, PROCEED TO DAMBA RESERVE LOADING ALONG THE ROAD, PROCEED TO DAMBA RESERVE LOADING AND OFF LOADING ALONG THE ROAD, PROCEED TO NHLONGA RESERVE LOADING AND OFF LOADING ALONG THE ROAD, PROCEED TO KWA-BRUSH RESERVE LOADING AND OFF LOADING AND TURN BACK TO KWADUVELA USING THE SAME ROUTE.

12.25



12.26	FROM ULUNDI TAXI RANK TURN RIGHT TO JOIN PRINCESS MAGOGO AND TURN LEFT TO JOIN KING DINIZULU HIGHWAY JOIN R66, PROCEED TO ULUNDI19 AND TURN RIGHT TO JOIN R34 PROCEED AND TURN LEFT TO JOIN R33, TURN LEFT AND PROCEED WITH R33 TO DUNDEE AND TURN RIGHT
12.27	TAXI RANK. OFFLOAD AND LOAD PASSENGERS BACK TO ULUNDI USING THE SAME ROUTE. KZPRERC2798353 - ULUNDI TO NEWCASTLE (LONG DISTANCE) FROM ULUNDI PLAZA TAXI RANK TURN RIGHT TO JOIN PRINCESS MAGOGO TURN LEFT TO JOIN KING DINUZULU HIGHWAY JOIN R66 TURN RIGHT TO
	JOIN R34 PROCEED AND TURN LEFT TO JOIN R 33 AND TURN LEFT PROCEED AND TURN RIGHT AT BLOOD RIVER INTERSECTION, PROCEED TURN LEFT TO JOIN P483 TURN LEFT TO JOIN N11 TURN RIGHT TO JOIN ALLEN STREET JOIN MURCHISON STREET AND TURN TO NEWCASTLE TAXI RANK USING VOORTREKKER STREET DROP PASSENGERS, PICK UP PASSENGERS AND RETURN TO ULUNDI USING THE SAME ROUTE.
12.28	KZPRERC2798402 - ULUNDI TO LADYSMITH (LONG DISTANCE) FROM ULUNDI TAXI RANK TURN RIGHT TO JOIN PRINCESS MAGOGO STREET, TURN LEFT TO JOIN KING DINUZULU HIGHWAY, PROCEED TO ULUNDI 19 TURN RIGHT TO JOIN R34, PROCEED TO R33, PROCEED TO DUNDEE PROCEED TO R602, PROCEED TO N11 BECOMING NEWCASTLE ROAD, PROCEED TO LADYSMITH TAXI RANK ON QUEEN STREET OFF LOADING AND LOADING AND BACK TO ULUNDI USING THE SAME ROUTE.
12.29	KZPRERC2798206 - ULUNDI VIA KWADUVELA TO JOHANNESBURG (LONG DISTANCE) FROM ULUNDI TAXI RANK TURN RIGHT TO JOIN PRINCESS MAGOGO STREET AND TURN RIGHT TO JOIN KING DINIZULU HIGHWAY AND TURN LEFT TO JOIN P522 PROCEED TO MADAKA RESERVE, PROCEED TO MAME RESERVE, PROCEED WITH P522/R66 AND TURN LEFT TO P487 TO KWACEZA PROCEED TO PHANGODE RESERVE, PROCEED TO EZIMFABENI RESERVE, PROCEED TO DLABANE RESERVE PROCEED, TO DAMBA RESERVE PROCEED TO NHLONGA RESERVE, PROCEED TO KWADUVELA RESERVE PROCEED TO NHLONGA RESERVE, PROCEED TO MHONGOZINI SCHOOL PROCEED TO KWADUVELA LADDING PROCEED TO FORMADIVELA LADDING PROCEED TO P487, TURN RIGHT TO JOIN R34, AND TURN RIGHT TOWARDS VRYHEID, AND TURN LEFT TO JOIN R33 TURN RIGHT PROCEED TO JOIN N11 PROCEED TO VOLKRUST PROCEED TO R32, PROCEED TO N3, PROCEED TO M2 PROCEED TO JOIN RISSIK STREET PROCEED TO PARK CITY RANK, LOADING AND OFF LOADING ALONG THE ROAD AND TURN BACK TO ULUNDI USING THE SAME ROUTE.

2)



GAZETTE

LGKZNG33-2022-NOV

REGION: ALL

Gazette Number: LGKZNG33-2022-NOV

1)	Application Number: AFF0143011	2)	Gazette Number: LGRZNG55-2022-NOV
3)	Applicant: NS SISOKA ID NO. 8702156051081 Association: MAHLABATHINI-ULUNDI TRANS. ASSOCIATION	4)	Applicant Address: P O BOX 8649 ULUNDI 3838
5)	Existing Licence Holder: NOT APPLICABLE ID NO. NOT APPLICABLE	6)	Existing Licence Holder Address: NOT APPLICABLE
7)	Type of application: ADD AUTHORISATIONS/ROUTES	8)	Operating Licence Number: LGKZN0803000081
9)	Vehicle Type: MINIBUS	10)	1 X 15 (SEATED) + 0 (STANDING)
11)	Region: ZULULAND		
12.1	KZPRERC2797030 - ULUNDI TO MABEDLANA (LOCAL) FROM ULUNDI PLAZA TAXI RANK TURN RIGHT TO JOIN PRINCESS MAGOGO GUMEDE STREET WHICH BECOMES UMKHULUTSHANE STREET AND TURN' LOADING AND OFFLOADING ALONG THE ROAD, TURN RIGHT ON THE RESE OFFLOADING ALONG THE ROAD AND TURN BACK TO ULUNDI PLAZA TAXI R.	TO JOIN RVOIR T	P734 ROAD TO NDLOVANE HIGH SCHOOL ROAD.GO STRAIGHT, ANKS TOWARDS MHLAHLANE RESERVE LOADING AND
12.2	KZPRERC2797079 - ULUNDI TO MKHAZANA (LOCAL) FROM ULUNDI PLAZA TAXI RANK TURN RIGHT TO JOIN PRINCESS MAGOGO LOADING ALONG THE ROAD STRAIGHT AND PASS MAQHINGA HIGH SCHOO BACK TOWARDS WHITE UMFOLOZI BRIDGE TOWARDS KWAMJIBHA RESERV ROUTE.	L TURN	RIGHT TOWARDS GODLUMKHONTO PRIMARY SCHOOL AND TURN
12.3	KZPRERC2797128 - ULUNDI TO UNIT A (LOCAL) FROM ULUNDI PLAZA TAXI RANK TURN RIGHT TO JOIN PRINCESS MAGOGO MNYAMANA ROAD TURN LEFT TO JOIN MFOLOZI STREET AND TURN BACK		
12.4	KZPRERC2797177 - ULUNDI TO UNIT C & D (LOCAL) FROM ULUNDI PLAZA TAXI RANK TURN RIGHT TO JOIN PRINCESS MAGOGO PASS UNIT C LOADING AND OFF LOADING ALONG THE ROAD PASS, PRINCE SECTION D AND TURN LEFT TO JOIN DR. DENNIS MADIDE STREET PROCEE THE ROAD TURN RIGHT TO JON F.T MDLALOSE STREET LOADING AND OFF USING THE SAME ROUTE.	DABULA DING TO	AMANZI SCHOOL TURN RIGHT TO JOIN KING SHAKA STREET TO EMTHONJANENI STREET LOADING AND OFF LOADING ALONG
12.5	KZPRERC2797226 - ULUNDI TO MASHONA (LOCAL) FROM ULUNDI PLAZA TAXI RANK TURN RIGHT TO JOIN PRINCESS MAGOGO LOADING ALONG THE ROAD, PASS MAHLABATHINI PRIMARY SCHOOL TURN PROCEED TO ST. FRANCIS HOSPITAL AND TURN BACK TO ULUNDI PLAZA T.	RIGHT	TO JOIN P702 LOADING AND OFF LOADING ALONG THE ROAD
12.6	KZPRERC2797275 - ULUNDI TO NKONJENI (LOCAL) FROM ULUNDI PLAZA TAXI RANK TURN RIGHT TO JOIN PRINCESS MAGOGO JOIN P244/MAYIWANE-MASHONA JUNCTION TURN RIGHT WITH D1721 TO NY PROCEED TO KWAPHINDANGENE RESERVE LOADING AND OFF LOADING AL LOADING ALONG THE ROAD, PROCEED WITH D1717 TO VEZUNYAWO AND RANK USING THE SAME ROUTE.	KONJENI LONG TH	HOSPITAL LOADING AND OFF LOADING ALONG THE ROAD HE ROAD, PROCEED TO KWANGILAZI STORE LOADING AND OFF
12.7	KZPRERC2797324 - ULUNDI TO NHLAZATSHE (LOCAL) FROM ULUNDI PLAZA TAXI RANK TURN RIGHT TO JOIN PRINCESS MAGOGO LEFT WITH P244 PROCEED TO MHLAHLANE RESERVE LOADING AND OFF LO NHLAZATSHE RESERVE LOADING AND OFF LOADING ALONG THE ROAD AN	DADING.	ALONG THE ROAD, PASS THWASANE HIGH SCHOOL PROCEED TO
12.8	KZPRERC2797373 - ULUNDI TO XOLO \ LOMO (LOCAL) FROM ULUNDI PLAZA TAXI RANK TURN RIGHT TO JOIN PRINCESS MAGOGO RIGHT TO JOIN P702 PROCEED AND PASS MASHONA, PASS ST FRANSIS, PA ROAD AND PROCEED TO XOLO LOADING AND OFF LOADING ALONG THE R ALONG THE ROAD AND TURN LEFT TO XASANA RESERVE LOADING AND OF LOMO RESERVE LOADING AND OFF LOADING ALONG THE ROAD, PROCEED PROCEED WITH P702 AND PASS LOMO CLINIC LOADING AND OFF LOADING WITHP702 LOADING AND OFF LOADING ALONG THE ROAD AND TURN BACK	ASS KWA OAD PR FF LOAD! TO ISIP ALONG	NUTHELA RESERVE, LOADING AND OFF LOADING ALONG THE OCEED TO ISPHIVA RESERVELOMO LOADING AND OFF LOADING NG ALONG THE ROAD.AND TURN BACK TO P702 PROCEED TO HIVA RESERVE LOADING AND OFF LOADING ALONG THE ROAD THE ROAD AND PASS MTHUNZIWOXOLO SCHOOL PROCEED
12.9	KZPRERC2797422 - ULUNDI TO NTANDAKUWELA (LOCAL). FROM ULUNDI PLAZA TAXI RANK TURN RIGHT TO JOIN PRINCESS MAGOGO RIGHT TO JOIN P702 AND PROCEED TO NTANDAKUWELA RESERVE LOADIN RESERVE LOADING AND OFF LOADING ALONG THE ROAD, PROCEED TO SA ALONG THE ROAD AND TURN BACK TO ULUNDI –PLAZA TAXI RANK USING T	ig and c angoyai	OFF LOADING ALONG THE ROAD, PROCEED TO MANEKWANE NE RESERVE LOADING AND OFF LOADING AND OFF LOADING
12.10	KZPRERC2797471 - ULUNDI TO WELA (LOCAL) FROM ULUNDI-PLAZA TAXI RANK TURN RIGHT TO JOIN PRINCESS MAGOOG WITH P702 AND TURN RIGHT TO WELA RESERVE LOADING AND OFF LOADIN WITH SAME ROUTE TO ULUNDI-PLAZA TAXI RANK.		
12.11	KZPRERC2797520 - ULUNDI TO ZONDELA (LOCAL) FROM ULUNDI – PLAZA TAXI RANK TURN LEFT TO JOIN PRINCESS MAGOGO JOIN KING MPANDE STREET, PASS KING MAGEBA PUBLIC SCHOOL AND BAG	O AND TU	IRN LEFT TO JOIN KING ZWELITHINI ROAD, AND TURN RIGHT TO LUNDI –PLAZA TAXI RANK WITH SAME ROUTE.
12.12	KZPRERC2797569 - ULUNDI TO THOKOZA (LOCAL) FROM ULUNDI – PLAZA TAXI RAMK TURN RIGHT TO JOIN PRINCESS MAGOG KING CETSHWAYO HIGHWAYYP700 TURN RIGHT TOWARDS THENGISANGAY LOADING ALONG THE ROAD PROCEED TO THOKOZA RESERVE AND RETUR	E PRIMA	RY SCHOOL AND PASS THOKOZA STORE LOADING AND OFF
12.13	KZPRERC2797618 - ULUNDI TO EZIHLABENI (LOCAL) FROM ULUNDI-PLAZA TAXI RANK TURN RIGHT TO JOIN PRINCESS MAGOGO JOIN KING CETSHWAYOP700 PASS ONDINI MUSEUM TURN LEFT TO NDAYII ULUNDI PLAZA TAXI RANK WITH SAME ROUTE.		



LGKZNG33-2022-NOV

REGION: ALL

12.14

KZPRERC2797667 - ULUNDI TO NHLUNGWANE (LOCAL)
FROM ULUNDI - PLAZA TAXI RANK TURN RIGHT TO JOIN PRINCESS MAGOGO AND TURN LEFT TO JOIN KING CETSHWAYO HIGHWAY \P700 PASS
NQUNQE PRIMARY SCHOOL, PASS MLABA TRIBAL AUTHORITY SCHOOL, TURN LEFT TO NTILINGWE RESERVE LOADING AND OFF LOADING ALONG
THE ROAD AND TURN BACK TO P700 TURN LEFT TO KWATHUTHU, PROCEED TO NKONJANE LOADING AND OFF LOADING ALONG THE ROAD, AND
TURN BACK TO P700, TURN LEFT TO NTABANKULU RESERVE LOADING AND OFF LOADING ALONG THE ROAD. TURN BACK TO P700 PROCEED TO
DINDI RESERVE WITH P700 LOADING AND OFF LOADING ALONG THE ROAD, TURN RIGHT WITH D1702 TO NJOMELWANE RESERVE LOADING AND OFF
LOADING ALONG THE ROAD AND TURN BACK TO P700 PROCEED AND PASS NHLUNGWANE HIGH SCHOOL TURN LEFT TO ZILULWANE RESERVE
LOADING ALONG THE ROAD AND BACK TO P700 PROCEED AND TURN RIGHT WITH D1733 TO NOULWANE RESERVE LOADING AND OFF
LOADING ALONG THE ROAD AND BACK TO P700 PROCEED AND TURN LEFT WITH HLUSHWANA PRIMARY SCHOOL TO BHEKIMBAZO RESERVE AND
BACK TO ULUNDI-PLAZA TAXI RANK USING THE SAME ROUTE. BACK TO ULUNDI-PLAZA TAXI RANK USING THE SAME ROUTE

12.15 KZPRERC2797716 - ULUNDI TO OKHUKHO (LOCAL)

FROM ULUNDI PLAZA TAXI RANK TURN RIGHT TO JOIN PRINCESS MAGOGO STREET, AND TURN LEFT TO JOIN KING DINIZULU HIGHWAY AND TURN LEFT TO KING CETSHWAYO\P700 PASS MGABABA RESERVE LOADING AND OFF LOADING ALONG THE ROAD PROCEED TO OKHUKHO MINE AND TURN BACK TO ULUNDI PLAZA TAXI RANK USING THE SAME ROUTE.

12.16

KZPRERC2797765 - ULUNDI TO DUMANENI (LOCAL) FROM ULUNDI PLAZA TAXI RANK TURN RIGHT TO JOIN PRINCESS MAGOGO STREET AND TURN LEFT TO KING CETSHWAYO\P700 AND TURN RIGHT TO DUMANENI RESERVE LOADING AND OFF LOADING ALONG THE ROAD PASS TSHENILOLWAZI SCHOOL PROCEED TO DUMANENI AND PASS KWAMAYISE STORE AND PROCEED TO EKUJULENI SCHOOL AND TURN BACK TO ULUNDI-PLAZA TAXI RANK USING THE SAME ROUTE

12.17 KZPRERC2797814 - ULUNDI TO HLOPHEKHULU (LOCAL)

FROM ULUNDI-PLAZA TAXI RANK TURN RIGHT TO PRINCESS MAGOGO STREET AND TURN LEFT TO KING DINIZULU HIGHWAY AND TURN LEFT TO KING CETSHWAYO AND TURN LEFT WITH D1700 PROCEED TO HLOPHEKHULU TURN RIGHT TO D1715 PASS KWAGIJIMA STORE AND TURN BACK AND TURN BACK AND TURN BACK AT HLOPHEKHULU RESERVE AND TURN BACK TO ULUNDI-PLAZA TAXI RANK USING THE SAME ROUTE.

12.18

KZPRERC2797863 - ULUNDI TO KWACEZA (LOCAL)
FROM ULUNDI PLAZA TAXI RANK ASSOCIATION TURN RIGHT TO JOIN PRINCESS MAGOGO STREET AND TURN RIGHT TO JOIN KING DINUZULU
HIGHWAY PROCEED TO JOIN P522,PROCEED TO MADAKA RESERVE LOADING AND OFF LOADING ALONG THE ROAD, PROCEED TO NDINDE RESERVE
LOADING AND OFF LOADING ALONG THE ROAD, PROCEED TO MAME RESERVE, LOADING AND OFF LOADING ALONG THE ROAD PROCEED WITH
P52/R66 AND TURN LEFT WITH P487 TO KWACEZA PROCEED TO PHANGODE RESERVE LOADING AND OFF LOADIND ALONG THE ROAD, PROCEED
TO EZIMFABENI RESERVE LOADING AND OFF LOADING ALONG THE ROAD, PROCEED ROAD, PROCEED TO DAMBA RESERVE LOADING AND OFF LOADING ALONG THE ROAD, PROCEED TO MILONGA RESERVE LOADING AND OFF LOADING AND HOSPITAL AND TURN BACK TO CEZA HOSPITAL, PROCEED TO MPHONGOZINI SCHOOL LOADING AND OFF LOADING ALONG THE ROAD AND BACK TO ULUNDI PLAZA TAXI RANK USING THE SAME ROUTE.

12.19

KZPRERC2797912 - ULUNDI TO ISITETEMUN IDLEBE (LOCAL)
FROM ULUNDI-TAXI RANK AND TURN RIGHT TO JOIN PRINCESS MAGOGO STREET AND TURN RIGHT TO JOIN KING DINIZULU HIGHWAY AND TURN
LEFT TO JOIN P244 AND PROCEED PASS NKONJENI AREA, AND PROCEED TO MHLAHLANE RESERVE AND TURN RIGHT TO JOIN P704 PROCEED TO
KWAMAHLEZA RESERVE AND TURN RIGHT TO JOIN 2292, PROCEED TO GOQO RESERVE, PROCEED TO KWANGENETSHENI RESERVE AND TURN BACK
TO JOIN P704, PROCEED AND PASS IDLEBE STORE AND TURN RIGHT TO D1718, PASS IDLEBE SCHOOL AND TURN RIGHT WITH 2293 PROCEED TO
OGODWENI RESERVE PROCEED TO D1718 AND TURN RIGHT WITH P704 PASS MWELASE PRIMARY SCHOOL PROCEED TO MLOVU RESERVE AND
TURN BACK WITH P704 AND TURN RIGHT WITH D1719 TO ISITETEMU RESERVE LOADING AND OFF LOADING ALONG THE ROAD AND TURN BACK TO
ULUNDI -PLAZA TAXI RANK USING THE SAME ROUTE.

12.20 KZPRERC2797961 - ULUNDI TO OSUTHU (LOCAL)

TO FROM ULUNDI PLAZA TAXI RANK TURN RIGHT TO JOIN PRINCESS MAGOGO STREET AND TURN RIGHT TO JOIN KING DINIZULU HIGHWAY PROCEED TO P522 PASS NDINDE RESERVE PROCEED PASS KWAMAME TURN LEFT WITH D1820 TO OSUTU RESERVE LOADING AND OFF LOADING ALONG THE ROAD PROCEED PASS SONKESHANA PRIMARY SCHOOL LOADING AND OFF LOADING ALONG THE ROAD ,PROCEED AND PASS OSUTHU SCHOOL LOADING AND OFF LOADING ALONG THE ROAD PROCEED AND PASS QUEEN KAMSWELI SCHOOL LOADING AND OFF LOADING ALONG THE ROAD AND PROCEED TO OSUTHU TAXI RANK LOADING AND OFF LOADING ALONG THE ROAD AND TURN BACK TO ULUNDI PLAZA TAXI RANK USING THE SAME ROUTE

12.21

KZPRERC2798010 - ULUNDI TO ESIGODIPHOLA (LOCAL)
FROM ULUNDI PLAZA TAXI RANK AND TURN RIGHT TO JOIN PRINCESS MAGOGO STREET AND TURN LEFT TO JOIN KING DINIZULU HIGHWAY AND
TURN RIGHT TO JOIN R34 LOADING AND OFF LOADING ALONG THE ROAD PROCEED AND PASS MAKHOSINI RESERVE AND TURN RIGHT TO
LANDULWAZI PRIMARY SCHOOL AND PROCEED TO ESIGODIPHOLA RESERVE LOADING AND OFF LOADING ALONG THE ROAD, PROCEED AND PASS
LANDULWAZI PRIMARY SCHOOL LOADING AND OFF LOADING ALONG THE ROAD AND TURN BACK TO ULUNDI PLAZA TAXI RANK USING THE SAME ROUTE DETAILED

KZPRERC2798059 - ULUNDI TO DENNY DALTON (LOCAL) FROM ULUNDI PLAZA TAXI RANK AND TURN RIGHT TO JOIN PRINCESS MAGOGO STREET AND TURN LEFT TO JOIN KING DINIZULU HIGHWAY PROCEED TO ULUNDI 19 WITH P52 AND TURN HIGHT TO JOIN PHINCESS MAGGIGS STREET AND TURN LEFT TO JOIN KING DINIZULU HIGHWAY
PROCEED TO ULUNDI 19 WITH P52 AND TURN RIGHT TO JOIN R34, PROCEED TO EMAKHOSINI RESERVE LOADING AND OFF LOADING ALLONG THE
PROCEED AND CROSS MAPHOMA BRIDGE PASS MPOFAZANA CRÈCHE PROCEED TO P47 AND TURN RIGHT TO DENNY DALTON PASS MDUMEZWENI
STORE LOADING AND OFF LOADING ALONG THE ROAD PROCEED AND TURN RIGHT WITH PASS BUHLEBELANGA SCHOOL LOADING AND OFF
LOADING ALONG THE ROAD AND TURN LEFT PASS MPUNGAMHLOPHE POLICE STATION LOADING AND OFF LOADING ALONG THE ROAD PASS
PENTECOSTAL CHURCH LOADING AND OFF LOADING ALONG THE ROAD PROCEED WITH D 3142 LOADING AND OFF LOADING ALONG THE ROAD AND TURN LEFT WITH D 3144 PROCEED TO EZIBOMVU RESERVE AND TURN BACK TO ULUNDI-PLAZA TAXI RANK USING THE SAME ROUTE

12.23

KZPRERC2798108 - ULUNDI TO BABANANGO (LOCAL DISTANCE)
FROM ULUNDI – PLAZA TAXI RANK AND TURN RIGHT TO JOIN PRINCESS MAGOGO STREET AND TURN LEFT TO JOIN KING DINIZULU HIGHWAY, AND
PROCEED TO ULUNDI 19 WITH R 66 TO JOIN R34 PASS EMAKHOSINI RESERVE AND TURN LEFT TO BABANANGO RESERVE WITH P432 LOADING AND
OFF LOADING ALONG THE ROAD PROCEED WITH P432 TO BABANAGO PASS KONINGSDAL FARM PROCEED AND CROSS MPEMBENI BRIDGE
PROCEED TO P250,LOADING AND OFF LOADING ALONG THE ROAD TURN RIGHT TO JOIN P48 PROCEED TO BABANANGO LOADING AND OFF LOADING ALONG THE ROAD, PASS BABANANGO VILLAGE PROCEED TO BABANANGO TAXI RANK AND TURN BACK TO ULUNDI -PLAZA TAXI RANK USING THE

KZPRERC2798157 - ULUNDI VIA KWACEZA TO VRYHEID (LONG DISTANCE) 12.24

FROM ULUNDI-PLAZA TAXI RANK TURN RIGHT TO JOIN PRINCESS MAGOGO STREET AND TURN RIGHT TO JOIN KING DINIZULU HIGHWAY PROCEED TO JOIN P522, PROCEED TO MADAKA RESERVE LOADING AND OFF LOADING ALONG THE ROAD, PROCEED TO NDINDE RESERVE LOADING AND OFF LOADING ALONG THE ROAD, PROCEED TO MAME RESERVE, LOADING AND OFF LOADING ALONG THE ROAD PROCEED WITH P522\ R66 AND TURN LOADING ALONG THE HOAD, PROCEED TO MAME RESERVE, LOADING AND OFF LOADING ALONG THE HOAD PROCEED WITH PS221 466 AND TURN LEFT TO KWA-CEZA PROCEED TO PHANGODE RESERVE, LOADING AND OFF LOADING ALONG THE ROAD, PROCEED TO EZIMFABENI RESERVE, LOADING AND OFF LOADING ALONG THE ROAD, PROCEED TO DAMBA RESERVE LOADING ALONG THE ROAD, PROCEED TO DAMBA RESERVE LOADING AND OFF LOADING ALONG THE ROAD, PROCEED TO NHLONGA RESERVE LOADING AND OFF LOADING ALONG THE ROAD, PROCEED TO KWA-BRUSH RESERVE LOADING AND OFF LOADING AND TURN BACK TO KWADUVELA USING THE SAME ROUTE.

12.25



LGKZNG33-2022-NOV

12.26	KZPRERC2798304 - ULUNDI TO DUNDEE (LONG DISTANCE) FROM ULUNDI TAXI RANK TURN RIGHT TO JOIN PRINCESS MAGOGO AND TURN LEFT TO JOIN KING DINIZULU HIGHWAY JOIN R66, PROCEED TO ULUNDII9 AND TURN RIGHT TO JOIN R34 PROCEED AND TURN LEFT TO JOIN R33, TURN LEFT AND PROCEED WITH R33 TO DUNDEE AND TURN RIGHT TAXI RANK. OFFLOAD AND LOAD PASSENGERS BACK TO ULUNDI USING THE SAME ROUTE.
12.27	KZPRERC2798353 - ULUNDI TO NEWCASTLE (LONG DISTANCE) FROM ULUNDI PLAZA TAXI RANK TURN RIGHT TO JOIN PRINCESS MAGOGO TURN LEFT TO JOIN KING DINUZULU HIGHWAY JOIN R66 TURN RIGHT TO JOIN R34 PROCEED AND TURN LEFT TO JOIN R 33 AND TURN LEFT PROCEED AND TURN RIGHT AT BLOOD RIVER INTERSECTION, PROCEED TURN LEFT TO JOIN P483 TURN LEFT TO JOIN N11 TURN RIGHT TO JOIN ALLEN STREET JOIN MURCHISON STREET AND TURN TO NEWCASTLE TAXI RANK USING VOORTREKKER STREET DROP PASSENGERS, PICK UP PASSENGERS AND RETURN TO ULUNDI USING THE SAME ROUTE.
12.28	KZPRERC2798402 - ULUNDI TO LADYSMITH (LONG DISTANCE) FROM ULUNDI TAXI RANK TURN RIGHT TO JOIN PRINCESS MAGOGO STREET, TURN LEFT TO JOIN KING DINUZULU HIGHWAY, PROCEED TO ULUNDI 19 TURN RIGHT TO JOIN R34, PROCEED TO R33, PROCEED TO DUNDEE PROCEED TO R602, PROCEED TO N11 BECOMING NEWCASTLE ROAD, PROCEED TO LADYSMITH TAXI RANK ON QUEEN STREET OFF LOADING AND LOADING AND BACK TO ULUNDI USING THE SAME ROUTE.
12.29	KZPRERC2798206 - ULUNDI VIA KWADUVELA TO JOHANNESBURG (LONG DISTANCE) FROM ULUNDI TAXI RANK TURN RIGHT TO JOIN PRINCESS MAGOGO STREET AND TURN RIGHT TO JOIN KING DINIZULU HIGHWAY AND TURN LEFT TO JOIN PS22 PROCEED TO MADAKA RESERVE, PROCEED TO MAME RESERVE, PROCEED WITH PS22/R66 AND TURN LEFT TO P487 TO KWACEZA PROCEED TO PHANGODE RESERVE, PROCEED TO EZIMFABENI RESERVE, PROCEED TO DLABANE RESERVE PROCEED, TO DAMBA RESERVE PROCEED TO NHLONGA RESERVE, PROCEED TO KWABRUSH RESERVE, TURN WITH D1722 TO RESERVE, PROCEED TO KWADUVELA RESERVE PROCEED TO THULASIZWEVEZA HOSPITAL, PROCEED TO MHONGOZINI SCHOOL PROCEED TO WADUVELA LOADING PROCEED TO P487, TURN RIGHT TO JOIN R34, AND TURN RIGHT TOWARDS VRYHEID, AND TURN LEFT TO JOIN R33 TURN RIGHT PROCEED TO JOIN N11 PROCEED TO VOLKRUST PROCEED TO R23, PROCEED TO N3, PROCEED TO M2 PROCEED TO JOIN RISSIK STREET PROCEED TO PARK CITY RANK, LOADING AND OFF LOADING, ALONG THE ROAD, AND TURN BACK TO IN ILUND LISING THE SAME ROUTE.



LGKZNG33-2022-NOV

1)	Application Number: APP0143012	2)	Gazette Number: LGKZNG33-2022-NOV
3)	Applicant: NS SISOKA ID NO. 8702156051081 Association: MAHLABATHINI-ULUNDI TRANS. ASSOCIATION	4)	Applicant Address: P O BOX 8649 ULUNDI 3838
5)	Existing Licence Holder: NOT APPLICABLE ID NO. NOT APPLICABLE	6)	Existing Licence Holder Address: NOT APPLICABLE
7)	Type of application: ADD AUTHORISATIONS/ROUTES	8)	Operating Licence Number: LGKZN0803001245
9)	Vehicle Type: MINIBUS	10)	1 X 15 (SEATED) + 0 (STANDING)
11)	Region: ZULULAND		
12.1	KZPRERC2797030 - ULUNDI TO MABEDLANA (LOCAL) FROM ULUNDI PLAZA TAXI RANK TURN RIGHT TO JOIN PRINCESS MAGOGO GUMEDE STREET WHICH BECOMES UMKHULUTSHANE STREET AND TURN ' LOADING AND OFFLOADING ALONG THE ROAD, TURN RIGHT ON THE RESE OFFLOADING ALONG THE ROAD AND TURN BACK TO ULUNDI PLAZA TAXI RA	TO JOIN RVOIR TA	P734 ROAD TO NDLOVANE HIGH SCHOOL ROAD.GO STRAIGHT, ANKS TOWARDS MHLAHLANE RESERVE LOADING AND
12.2	KZPRERC2797079 - ULUNDI TO MKHAZANA (LOCAL) FROM ULUNDI PLAZA TAXI RANK TURN RIGHT TO JOIN PRINCESS MAGOGO LOADING ALONG THE ROAD STRAIGHT AND PASS MAQHINGA HIGH SCHOOI BACK TOWARDS WHITE UMFOLOZI BRIDGE TOWARDS KWAMJIBHA RESERV ROUTE.	L TURN I	RIGHT TOWARDS GODLUMKHONTO PRIMARY SCHOOL AND TURN
12.3	KZPRERC2797128 - ULUNDI TO UNIT A (LOCAL) FROM ULUNDI PLAZA TAXI RANK TURN RIGHT TO JOIN PRINCESS MAGOGO MNYAMANA ROAD TURN LEFT TO JOIN MFOLOZI STREET AND TURN BACK T		
12.4	KZPRERC2797177 - ULUNDI TO UNIT C & D (LOCAL) FROM ULUNDI PLAZA TAXI RANK TURN RIGHT TO JOIN PRINCESS MAGOGO PASS UNIT C LOADING AND OFF LOADING ALONG THE ROAD PASS, PRINCE SECTION D AND TURN LEFT TO JOIN DR. DENNIS MADIDE STREET PROCEEI THE ROAD TURN RIGHT TO JON F.T MDLALOSE STREET LOADING AND OFF USING THE SAME ROUTE.	DABULA DING TO	AMANZI SCHOOL TURN RIGHT TO JOIN KING SHAKA STREET TO EMTHONJANENI STREET LOADING AND OFF LOADING ALONG
12.5	KZPRERC2797226 - ULUNDI TO MASHONA (LOCAL) FROM ULUNDI PLAZA TAXI RANK TURN RIGHT TO JOIN PRINCESS MAGOGO LOADING ALONG THE ROAD, PASS MAHLABATHINI PRIMARY SCHOOL TURN PROCEED TO ST. FRANCIS HOSPITAL AND TURN BACK TO ULUNDI PLAZA TA	RIGHT	TO JOIN P702 LOADING AND OFF LOADING ALONG THE ROAD
12.6	KZPRERC2797275 - ULUNDI TO NKONJENI (LOCAL) FROM ULUNDI PLAZA TAXI RANK TURN RIGHT TO JOIN PRINCESS MAGOGO JOIN P244MAYIWANE-MASHONA JUNCTION TURN RIGHT WITH D1721 TO NK PROCEED TO KWAPHINDANGENE RESERVE LOADING AND OFF LOADING AL LOADING ALONG THE ROAD, PROCEED WITH D1717 TO VEZUNYAWO AND RANK USING THE SAME ROUTE.	CONJENI LONG TH	HOSPITAL LOADING AND OFF LOADING ALONG THE ROAD IE ROAD, PROCEED TO KWANGILAZI STORE LOADING AND OFF
12.7	KZPRERC2797324 - ULUNDI TO NHLAZATSHE (LOCAL) FROM ULUNDI PLAZA TAXI RANK TURN RIGHT TO JOIN PRINCESS MAGOGO LEFT WITH P244 PROCEED TO MHLAHLANE RESERVE LOADING AND OFF LO NHLAZATSHE RESERVE LOADING AND OFF LOADING ALONG THE ROAD ANI	ADING A	ALONG THE ROAD, PASS THWASANE HIGH SCHOOL PROCEED TO
12.8	KZPRERC2797373 - ULUNDI TO XOLO \ LOMO (LOCAL) FROM ULUNDI PLAZA TAXI RANK TURN RIGHT TO JOIN PRINCESS MAGOGO RIGHT TO JOIN P702 PROCEED AND PASS MASHONA, PASS ST FRANSIS, PA ROAD AND PROCEED TO XOLO LOADING AND OFF LOADING ALONG THE RI ALONG THE ROAD AND TURN LEFT TO XASANA RESERVE LOADING AND OF LOMO RESERVE LOADING AND OFF LOADING ALONG THE ROAD, PROCEED PROCEED WITH P702 AND PASS LOMO CLINIC LOADING AND OFF LOADING WITHP702 LOADING AND OFF LOADING ALONG THE ROAD AND TURN BACK	SS KWA DAD PR F LOADI TO ISIPI ALONG	VUTHELA RESERVE, LOADING AND OFF LOADING ALONG THE OCEED TO ISPHIVA RESERVELLOMO LOADING AND OFF LOADING NG ALONG THE ROAD.AND TURN BACK TO P702 PROCEED TO HIVA RESERVE LOADING AND OFF LOADING ALONG THE ROAD THE ROAD AND PASS MTHUNZIWOXOLO SCHOOL PROCEED
12.9	KZPRERC2797422 - ULUNDI TO NTANDAKUWELA (LOCAL). FROM ULUNDI PLAZA TAXI RANK TURN RIGHT TO JOIN PRINCESS MAGOGO RIGHT TO JOIN P702 AND PROCEED TO NTANDAKUWELA RESERVE LOADIN RESERVE LOADING AND OFF LOADING ALONG THE ROAD, PROCEED TO SA ALONG THE ROAD AND TURN BACK TO ULUNDI –PLAZA TAXI RANK USING T	g and c Ngoyai	OFF LOADING ALONG THE ROAD, PROCEED TO MANEKWANE NE RESERVE LOADING AND OFF LOADING AND OFF LOADING
12.10	KZPRERC2797471 - ULUNDI TO WELA (LOCAL) FROM ULUNDI-PLAZA TAXI RANK TURN RIGHT TO JOIN PRINCESS MAGOOG WITH P702 AND TURN RIGHT TO WELLA RESERVE LOADING AND OFF LOADIN WITH SAME ROUTE TO ULUNDI-PLAZA TAXI RANK.		
12.11	KZPRERC2797520 - ULUNDI TO ZONDELA (LOCAL) FROM ULUNDI – PLAZA TAXI RANK TURN LEFT TO JOIN PRINCESS MAGOGO JOIN KING MPANDE STREET, PASS KING MAGEBA PUBLIC SCHOOL AND BAC		
12.12	KZPRERC2797569 - ULUNDI TO THOKOZA (LOCAL) FROM ULUNDI – PLAZA TAXI RANK TURN RIGHT TO JOIN PRINCESS MAGOG KING CETSHWAYO HIGHWAYP700 TURN RIGHT TOWARDS THENGISANGAY LOADING ALONG THE ROAD PROCEED TO THOKOZA RESERVE AND RETURI	E PRIMA	RY SCHOOL AND PASS THOKOZA STORE LOADING AND OFF
12.13	KZPRERC2797618 - ULUNDI TO EZIHLABENI (LOCAL) FROM ULUNDI-PLAZA TAXI RANK TURN RIGHT TO JOIN PRINCESS MAGOGO JOIN KING CETSHWAYO\P700 PASS ONDINI MUSEUM TURN LEFT TO NDAYIN ULUNDI PLAZA TAXI RANK WITH SAME ROUTE.		
	OZONOTI ZIZI TIVANI ANTI OTALI NOCIZI		



LGKZNG33-2022-NOV

REGION: ALL

KZPRERC2797667 - ULUNDI TO NHLUNGWANE (LOCAL)
FROM ULUNDI - PLAZA TAXI RANK TURN RIGHT TO JOIN PRINCESS MAGOGO AND TURN LEFT TO JOIN KING CETSHWAYO HIGHWAY \P700 PASS
NQUNQE PRIMARY SCHOOL, PASS MLABA TRIBAL AUTHORITY SCHOOL, TURN LEFT TO NTILINGWE RESERVE LOADING AND OFF LOADING ALONG
THE ROAD AND TURN BACK TO P700 TURN LEFT TO KWATHUTHU, PROCEED TO NKONJANE LOADING AND OFF LOADING ALONG THE ROAD, AND
TURN BACK TO P700, TURN LEFT TO NTABANKULU RESERVE LOADING AND OFF LOADING ALONG THE ROAD. TURN BACK TO P700 PROCEED TO
DINDI RESERVE WITH P700 LOADING AND OFF LOADING ALONG THE ROAD ,TURN RIGHT WITH D1702 TO NJOMELWANE RESERVE LOADING AND OFF
LOADING ALONG THE ROAD AND TURN BACK TO P700 PROCEED AND PASS NHLUNGWANE HIGH SCHOOL TURN LEFT TO ZILULWANE RESERVE
LOADING ALONG THE ROAD AND BACK TO P700 PROCEED AND TURN RIGHT WITH D1733 TO NOULWANE RESERVE LOADING AND OFF
LOADING ALONG THE ROAD AND BACK TO P700 PROCEED AND TURN LEFT WITH HLUSHWANA PRIMARY SCHOOL TO BHEKIMBAZO RESERVE AND
BACK TO ULUNDI-PLAZA TAXI RANK USING THE SAME ROUTE. 12.14

12.15 KZPRERC2797716 - ULUNDI TO OKHUKHO (LOCAL)

BACK TO ULUNDI-PLAZA TAXI RANK USING THE SAME ROUTE

FROM ULUNDI PLAZA TAXI RANK TURN RIGHT TO JOIN PRINCESS MAGOGO STREET, AND TURN LEFT TO JOIN KING DINIZULU HIGHWAY AND TURN LEFT TO KING CETSHWAYO\P700 PASS MGABABA RESERVE LOADING AND OFF LOADING ALONG THE ROAD PROCEED TO OKHUKHO MINE AND TURN BACK TO ULUNDI PLAZA TAXI RANK USING THE SAME ROUTE.

12.16

KZPRERC2797765 - ULUNDI TO DUMANENI (LOCAL) FROM ULUNDI PLAZA TAXI RANK TURN RIGHT TO JOIN PRINCESS MAGOGO STREET AND TURN LEFT TO KING CETSHWAYO\P700 AND TURN RIGHT TO DUMANENI RESERVE LOADING AND OFF LOADING ALONG THE ROAD PASS TSHENILOLWAZI SCHOOL PROCEED TO DUMANENI AND PASS KWAMAYISE STORE AND PROCEED TO EKUJULENI SCHOOL AND TURN BACK TO ULUNDI-PLAZA TAXI RANK USING THE SAME ROUTE

KZPRERC2797814 - ULUNDI TO HLOPHEKHULU (LOCAL) 12.17

FROM ULUNDI-PLAZA TAXI RANK TURN RIGHT TO PRINCESS MAGOGO STREET AND TURN LEFT TO KING DINIZULU HIGHWAY AND TURN LEFT TO KING CETSHWAYO AND TURN LEFT WITH D1700 PROCEED TO HLOPHEKHULU TURN RIGHT TO D1715 PASS KWAGIJIMA STORE AND TURN BACK AND TURN BACK AND TURN BACK AT HLOPHEKHULU RESERVE AND TURN BACK TO ULUNDI-PLAZA TAXI RANK USING THE SAME ROUTE.

12.18

KZPRERC2797863 - ULUNDI TO KWACEZA (LOCAL)
FROM ULUNDI PLAZA TAXI RANK ASSOCIATION TURN RIGHT TO JOIN PRINCESS MAGOGO STREET AND TURN RIGHT TO JOIN KING DINUZULU
HIGHWAY PROCEED TO JOIN P522,PROCEED TO MADAKA RESERVE LOADING AND OFF LOADING ALONG THE ROAD, PROCEED TO NDINDE RESERVE
LOADING AND OFF LOADING ALONG THE ROAD, PROCEED TO MAME RESERVE, LOADING AND OFF LOADING ALONG THE ROAD PROCEED WITH
P52/R66 AND TURN LEFT WITH P487 TO KWACEZA PROCEED TO PHANGODE RESERVE LOADING AND OFF LOADIND ALONG THE ROAD, PROCEED
TO EZIMFABENI RESERVE LOADING AND OFF LOADING ALONG THE ROAD, PROCEED ROAD, PROCEED TO DAMBA RESERVE LOADING AND OFF LOADING ALONG THE ROAD, PROCEED TO MILONGA RESERVE LOADING AND OFF LOADING AND HOSPITAL AND TURN BACK TO CEZA HOSPITAL, PROCEED TO MPHONGOZINI SCHOOL LOADING AND OFF LOADING ALONG THE ROAD AND BACK TO ULUNDI PLAZA TAXI RANK USING THE SAME ROUTE.

12.19

KZPRERC2797912 - ULUNDI TO ISITETEMUN IDLEBE (LOCAL)
FROM ULUNDI-TAXI RANK AND TURN RIGHT TO JOIN PRINCESS MAGOGO STREET AND TURN RIGHT TO JOIN KING DINIZULU HIGHWAY AND TURN
LEFT TO JOIN P244 AND PROCEED PASS NKONJENI AREA, AND PROCEED TO MHLAHLANE RESERVE AND TURN RIGHT TO JOIN P704 PROCEED TO
KWAMAHLEZA RESERVE AND TURN RIGHT TO JOIN 2292, PROCEED TO GOQO RESERVE, PROCEED TO KWANGENETSHENI RESERVE AND TURN BACK
TO JOIN P704, PROCEED AND PASS IDLEBE STORE AND TURN RIGHT TO D1718, PASS IDLEBE SCHOOL AND TURN RIGHT WITH 2293 PROCEED TO
OGODWENI RESERVE PROCEED TO D1718 AND TURN RIGHT WITH P704 PASS MWELASE PRIMARY SCHOOL PROCEED TO MLOVU RESERVE AND
TURN BACK WITH P704 AND TURN RIGHT WITH D1719 TO ISITETEMU RESERVE LOADING AND OFF LOADING ALONG THE ROAD AND TURN BACK TO
ULUNDI -PLAZA TAXI RANK USING THE SAME ROUTE.

12.20 KZPRERC2797961 - ULUNDI TO OSUTHU (LOCAL)

TO FROM ULUNDI PLAZA TAXI RANK TURN RIGHT TO JOIN PRINCESS MAGOGO STREET AND TURN RIGHT TO JOIN KING DINIZULU HIGHWAY PROCEED TO P522 PASS NDINDE RESERVE PROCEED PASS KWAMAME TURN LEFT WITH D1820 TO OSUTU RESERVE LOADING AND OFF LOADING ALONG THE ROAD PROCEED PASS SONKESHANA PRIMARY SCHOOL LOADING AND OFF LOADING ALONG THE ROAD ,PROCEED AND PASS OSUTHU SCHOOL LOADING AND OFF LOADING ALONG THE ROAD PROCEED AND PASS QUEEN KAMSWELI SCHOOL LOADING AND OFF LOADING ALONG THE ROAD AND PROCEED TO OSUTHU TAXI RANK LOADING AND OFF LOADING ALONG THE ROAD AND TURN BACK TO ULUNDI PLAZA TAXI RANK USING THE SAME ROUTE

12.21

KZPRERC2798010 - ULUNDI TO ESIGODIPHOLA (LOCAL)
FROM ULUNDI PLAZA TAXI RANK AND TURN RIGHT TO JOIN PRINCESS MAGOGO STREET AND TURN LEFT TO JOIN KING DINIZULU HIGHWAY AND
TURN RIGHT TO JOIN R34 LOADING AND OFF LOADING ALONG THE ROAD PROCEED AND PASS MAKHOSINI RESERVE AND TURN RIGHT TO
LANDULWAZI PRIMARY SCHOOL AND PROCEED TO ESIGODIPHOLA RESERVE LOADING AND OFF LOADING ALONG THE ROAD, PROCEED AND PASS
LANDULWAZI PRIMARY SCHOOL LOADING AND OFF LOADING ALONG THE ROAD AND TURN BACK TO ULUNDI PLAZA TAXI RANK USING THE SAME ROUTE DETAILED

KZPRERC2798059 - ULUNDI TO DENNY DALTON (LOCAL) FROM ULUNDI PLAZA TAXI RANK AND TURN RIGHT TO JOIN PRINCESS MAGOGO STREET AND TURN LEFT TO JOIN KING DINIZULU HIGHWAY PROCEED TO ULUNDI 19 WITH P52 AND TURN HIGHT TO JOIN PHINCESS MAGGIGS STREET AND TURN LEFT TO JOIN KING DINIZULU HIGHWAY
PROCEED TO ULUNDI 19 WITH P52 AND TURN RIGHT TO JOIN R34, PROCEED TO EMAKHOSINI RESERVE LOADING AND OFF LOADING ALLONG THE
PROCEED AND CROSS MAPHOMA BRIDGE PASS MPOFAZANA CRÈCHE PROCEED TO P47 AND TURN RIGHT TO DENNY DALTON PASS MDUMEZWENI
STORE LOADING AND OFF LOADING ALONG THE ROAD PROCEED AND TURN RIGHT WITH PASS BUHLEBELANGA SCHOOL LOADING AND OFF
LOADING ALONG THE ROAD AND TURN LEFT PASS MPUNGAMHLOPHE POLICE STATION LOADING AND OFF LOADING ALONG THE ROAD PASS
PENTECOSTAL CHURCH LOADING AND OFF LOADING ALONG THE ROAD PROCEED WITH D 3142 LOADING AND OFF LOADING ALONG THE ROAD AND TURN LEFT WITH D 3144 PROCEED TO EZIBOMVU RESERVE AND TURN BACK TO ULUNDI-PLAZA TAXI RANK USING THE SAME ROUTE

12.23

KZPRERC2798108 - ULUNDI TO BABANANGO (LOCAL DISTANCE)
FROM ULUNDI – PLAZA TAXI RANK AND TURN RIGHT TO JOIN PRINCESS MAGOGO STREET AND TURN LEFT TO JOIN KING DINIZULU HIGHWAY, AND
PROCEED TO ULUNDI 19 WITH R 66 TO JOIN R34 PASS EMAKHOSINI RESERVE AND TURN LEFT TO BABANANGO RESERVE WITH P432 LOADING AND
OFF LOADING ALONG THE ROAD PROCEED WITH P432 TO BABANAGO PASS KONINGSDAL FARM PROCEED AND CROSS MPEMBENI BRIDGE
PROCEED TO P250,LOADING AND OFF LOADING ALONG THE ROAD TURN RIGHT TO JOIN P48 PROCEED TO BABANANGO LOADING AND OFF LOADING ALONG THE ROAD, PASS BABANANGO VILLAGE PROCEED TO BABANANGO TAXI RANK AND TURN BACK TO ULUNDI -PLAZA TAXI RANK USING THE

KZPRERC2798157 - ULUNDI VIA KWACEZA TO VRYHEID (LONG DISTANCE) 12.24

FROM ULUNDI-PLAZA TAXI RANK TURN RIGHT TO JOIN PRINCESS MAGOGO STREET AND TURN RIGHT TO JOIN KING DINIZULU HIGHWAY PROCEED TO JOIN P522, PROCEED TO MADAKA RESERVE LOADING AND OFF LOADING ALONG THE ROAD, PROCEED TO NDINDE RESERVE LOADING AND OFF LOADING ALONG THE ROAD, PROCEED TO MAME RESERVE, LOADING AND OFF LOADING ALONG THE ROAD PROCEED WITH P522\ R66 AND TURN LOADING ALONG THE HOAD, PROCEED TO MAME RESERVE, LOADING AND OFF LOADING ALONG THE HOAD PROCEED WITH PS221 466 AND TURN LEFT TO KWA-CEZA PROCEED TO PHANGODE RESERVE, LOADING AND OFF LOADING ALONG THE ROAD, PROCEED TO EZIMFABENI RESERVE, LOADING AND OFF LOADING ALONG THE ROAD, PROCEED TO DAMBA RESERVE LOADING ALONG THE ROAD, PROCEED TO DAMBA RESERVE LOADING AND OFF LOADING ALONG THE ROAD, PROCEED TO NHLONGA RESERVE LOADING AND OFF LOADING ALONG THE ROAD, PROCEED TO KWA-BRUSH RESERVE LOADING AND OFF LOADING AND TURN BACK TO KWADUVELA USING THE SAME ROUTE.

12.25



REGION: ALL

12.26 KZPRERC2798304 - ULUNDI TO DUNDEE (LONG DISTANCE)
FROM ULUNDI TAXI RANK TURN RIGHT TO JOIN PRINCESS MAGGGO AND TURN LEFT TO JOIN KING DINIZULU HIGHWAY JOIN R66, PROCEED TO
ULUNDI19 AND TURN RIGHT TO JOIN R34 PROCEED AND TURN LEFT TO JOIN R33, TURN LEFT AND PROCEED WITH R33 TO DUNDEE AND TURN RIGHT
TAXI RANK. OFFLOAD AND LOAD PASSENGERS BACK TO ULUNDI USING THE SAME ROUTE.

KZPRERC2798353 - ULUNDI TO NEWCASTLE (LONG DISTANCE)
FROM ULUNDI PLAZA TAXI RANK TURN RIGHT TO JOIN PRINCESS MAGGGO TURN LEFT TO JOIN KING DINUZULU HIGHWAY JOIN R66 TURN RIGHT TO
JOIN R34 PROCEED AND TURN LEFT TO JOIN R 33 AND TURN LEFT PROCEED AND TURN RIGHT AT BLOOD RIVER INTERSECTION, PROCEED TURN
LEFT TO JOIN P483 TURN LEFT TO JOIN N11 TURN RIGHT TO JOIN ALLEN STREET JOIN MURCHISON STREET AND TURN TO NEWCASTLE TAXI RANK
USING VOORTREKKER STREET DROP PASSENGERS, PICK UP PASSENGERS AND RETURN TO ULUNDI USING THE SAME ROUTE.

12.28 KZPRERC2798402 - ULUNDI TO LADYSMITH (LONG DISTANCE)
FROM ULUNDI TAXI RANK TURN RIGHT TO JOIN PRINCESS MAGGGO STREET, TURN LEFT TO JOIN KING DINUZULU HIGHWAY, PROCEED TO ULUNDI
19 TURN RIGHT TO JOIN R34, PROCEED TO R33, PROCEED TO DUNDEE PROCEED TO R602, PROCEED TO N11 BECOMING NEWCASTLE ROAD,
PROCEED TO LADYSMITH TAXI RANK ON QUEEN STREET OFF LOADING AND LOADING AND BACK TO ULUNDI USING THE SAME ROUTE.

12.29 KZPRERC2798206 - ULUNDI VIA KWADUVELA TO JOHANNESBURG (LONG DISTANCE)
FROM ULUNDI TAXI RANK TURN RIGHT TO JOIN PRINCESS MAGGGO STREET AND TURN RIGHT TO JOIN KING DINIZULU HIGHWAY AND TURN LEFT TO
JOIN P522 PROCEED TO MADAKA RESERVE, PROCEED TO MERSER TO TURN RIGHT TO JOIN KING DINIZULU HIGHWAY AND TURN LEFT TO
JOIN P522 PROCEED TO PHANGODE RESERVE, PROCEED TO MERSER PROCEED TO NHLONGA RESSERVE, PROCEED TO MENDRE RESERVE, PROCEED TO KWADUVELA RESERVE
PROCEED TO THILASIZWE/CEZA HOSPITAL, PROCEED TO MHONGOZINI SCHOOL PROCEED TO KWADUVELA LOADING PROCEED TO PA87, TURN
RIGHT TO JOIN R34, AND TURN RIGHT TOWARDS VRYHEID, AND TURN LEFT TO JOIN RISSIK STREET PROCEED TO PARK CITY RANK, LOADING AND
OFF LOADING AL



LGKZNG33-2022-NOV

1)	Application Number: APP0143014	2)	Gazette Number: LGKZNG33-2022-NOV
3)	Applicant: SS MBATHA ID NO. 7304070812085 Association: MAHLABATHINI-ULUNDI TRANS. ASSOCIATION	4)	Applicant Address: P O BOX 103 CEZA 3866
5)	Existing Licence Holder: NOT APPLICABLE ID NO. NOT APPLICABLE	6)	Existing Licence Holder Address: NOT APPLICABLE
7)	Type of application: ADD AUTHORISATIONS/ROUTES	8)	Operating Licence Number: LGKZN0803000771
9)	Vehicle Type: MINIBUS	10)	1 X 15 (SEATED) + 0 (STANDING)
11)	Region: ZULULAND		
12.1	KZPRERC2797030 - ULUNDI TO MABEDLANA (LOCAL) FROM ULUNDI PLAZA TAXI RANK TURN RIGHT TO JOIN PRINCESS MAGOG GUMEDE STREET WHICH BECOMES UMKHULUTSHANE STREET AND TUR LOADING AND OFFLOADING ALONG THE ROAD, TURN RIGHT ON THE RES OFFLOADING ALONG THE ROAD AND TURN BACK TO ULUNDI PLAZA TAXI	N TO JOIN SERVOIR T	P734 ROAD TO NDLOVANE HIGH SCHOOL ROAD.GO STRAIGHT, ANKS TOWARDS MHLAHLANE RESERVE LOADING AND
12.2	KZPRERC2797079 - ULUNDI TO MKHAZANA (LOCAL) FROM ULUNDI PLAZA TAXI RANK TURN RIGHT TO JOIN PRINCESS MAGOG LOADING ALONG THE ROAD STRAIGHT AND PASS MAQHINGA HIGH SCHC BACK TOWARDS WHITE UMFOLOZI BRIDGE TOWARDS KWAMJIBHA RESE ROUTE.	OL TURN	RIGHT TOWARDS GODLUMKHONTO PRIMARY SCHOOL AND TURN
12.3	KZPRERC2797128 - ULUNDI TO UNIT A (LOCAL) FROM ULUNDI PLAZA TAXI RANK TURN RIGHT TO JOIN PRINCESS MAGOO MNYAMANA ROAD TURN LEFT TO JOIN MFOLOZI STREET AND TURN BACI		
12.4	KZPRERC2797177 - ULUNDI TO UNIT C & D (LOCAL) FROM ULUNDI PLAZA TAXI RANK TURN RIGHT TO JOIN PRINCESS MAGOG PASS UNIT C LOADING AND OFF LOADING ALONG THE ROAD PASS, PRINC SECTION D AND TURN LEFT TO JOIN DR. DENNIS MADIDE STREET PROCE THE ROAD TURN RIGHT TO JON F.T MDLALOSE STREET LOADING AND OF USING THE SAME ROUTE.	CE DABUL EDING TO	AMANZI SCHOOL TURN RIGHT TO JOIN KING SHAKA STREET TO DEMTHONJANENI STREET LOADING AND OFF LOADING ALONG
12.5	KZPRERC2797226 - ULUNDI TO MASHONA (LOCAL) FROM ULUNDI PLAZA TAXI RANK TURN RIGHT TO JOIN PRINCESS MAGOG LOADING ALONG THE ROAD, PASS MAHLABATHINI PRIMARY SCHOOL TUP PROCEED TO ST. FRANCIS HOSPITAL AND TURN BACK TO ULUNDI PLAZA	RN RIGHT	TO JOIN P702 LOADING AND OFF LOADING ALONG THE ROAD
12.6	KZPRERC2797275 - ULUNDI TO NKONJENI (LOCAL) FROM ULUNDI PLAZA TAXI RANK TURN RIGHT TO JOIN PRINCESS MAGOG JOIN P244/MAYIWANE-MASHONA JUNCTION TURN RIGHT WITH D1721 TO PROCEED TO KWAPHINDANGENE RESERVE LOADING AND OFF LOADING LOADING ALONG THE ROAD, PROCEED WITH D1717 TO VEZUNYAWO ANI RANK USING THE SAME ROUTE.	NKONJEN ALONG TI	I HOSPITAL LOADING AND OFF LOADING ALONG THE ROAD HE ROAD, PROCEED TO KWANGILAZI STORE LOADING AND OFF
12.7	KZPRERC2797324 - ULUNDI TO NHLAZATSHE (LOCAL) FROM ULUNDI PLAZA TAXI RANK TURN RIGHT TO JOIN PRINCESS MAGOG LEFT WITH P244 PROCEED TO MHLAHLANE RESERVE LOADING AND OFF NHLAZATSHE RESERVE LOADING AND OFF LOADING ALONG THE ROAD A	LOADING	ALONG THE ROAD, PASS THWASANE HIGH SCHOOL PROCEED TO
12.8	KZPRERC2797373 - ULUNDI TO XOLO \ LOMO (LOCAL) FROM ULUNDI PLAZA TAXI RANK TURN RIGHT TO JOIN PRINCESS MAGOG RIGHT TO JOIN P702 PROCEED AND PASS MASHONA, PASS ST FRANSIS, ROAD AND PROCEED TO XOLO LOADING AND OFF LOADING ALONG THE ALONG THE ROAD AND TURN LEFT TO XASANA RESERVE LOADING AND O LOMO RESERVE LOADING AND OFF LOADING ALONG THE ROAD, PROCEE PROCEED WITH P702 AND PASS LOMO CLINIC LOADING AND OFF LOADIN WITHP702 LOADING AND OFF LOADING ALONG THE ROAD AND TURN BAG	PASS KWA ROAD PE OFF LOAD ED TO ISIP IG ALONG	AVUTHELA RESERVE, LOADING AND OFF LOADING ALONG THE ROCED TO ISPHIVA RESERVELOMO LOADING AND OFF LOADING ING ALONG THE ROAD AND TURN BACK TO P702 PROCEED TO HIVA RESERVE LOADING AND OFF LOADING ALONG THE ROAD THE ROAD AND PASS MTHUNZIWOXOLO SCHOOL PROCEED
12.9	KZPRERC2797422 - ULUNDI TO NTANDAKUWELA (LOCAL). FROM ULUNDI PLAZA TAXI RANK TURN RIGHT TO JOIN PRINCESS MAGOG RIGHT TO JOIN P702 AND PROCEED TO NTANDAKUWELA RESERVE LOAD RESERVE LOADING AND OFF LOADING ALONG THE ROAD, PROCEED TO 3 ALONG THE ROAD AND TURN BACK TO ULUNDI –PLAZA TAXI RANK USING	ING AND (SANGOYA	OFF LOADING ALONG THE ROAD, PROCEED TO MANEKWANE NE RESERVE LOADING AND OFF LOADING AND OFF LOADING
12.10	KZPRERC2797471 - ULUNDI TO WELA (LOCAL) FROM ULUNDI-PLAZA TAXI RANK TURN RIGHT TO JOIN PRINCESS MAGOO WITH P702 AND TURN RIGHT TO WELA RESERVE LOADING AND OFF LOAI WITH SAME ROUTE TO ULUNDI-PLAZA TAXI RANK.		
12.11	KZPRERC2797520 - ULUNDI TO ZONDELA (LOCAL) FROM ULUNDI – PLAZA TAXI RANK TURN LEFT TO JOIN PRINCESS MAGOO JOIN KING MPANDE STREET, PASS KING MAGEBA PUBLIC SCHOOL AND B		
12.12	KZPRERC2797569 - ULUNDI TO THOKOZA (LOCAL) FROM ULUNDI – PLAZA TAXI RANK TURN RIIGHT TO JOIN PRINCESS MAGC KING CETSHWAYO HIGHWAYP700 TURN RIGHT TOWARDS THENGISANG/ LOADING ALONG THE ROAD PROCEED TO THOKOZA RESERVE AND RETL	AYE PRIMA	ARY SCHOOL AND PASS THOKOZA STORE LOADING AND OFF
12.13	KZPRERC2797618 - ULUNDI TO EZIHLABENI (LOCAL) FROM ULUNDI-PLAZA TAXI RANK TURN RIGHT TO JOIN PRINCESS MAGOO JOIN KING CETSHWAYOVP700 PASS ONDINI MUSEUM TURN LEFT TO NDA' ULUNDI PLAZA TAXI RANK WITH SAME ROUTE.		



LGKZNG33-2022-NOV

REGION: ALL

12.14

KZPRERC2797667 - ULUNDI TO NHLUNGWANE (LOCAL)
FROM ULUNDI - PLAZA TAXI RANK TURN RIGHT TO JOIN PRINCESS MAGOGO AND TURN LEFT TO JOIN KING CETSHWAYO HIGHWAY \P700 PASS
NQUNQE PRIMARY SCHOOL, PASS MLABA TRIBAL AUTHORITY SCHOOL, TURN LEFT TO NTILINGWE RESERVE LOADING AND OFF LOADING ALONG
THE ROAD AND TURN BACK TO P700 TURN LEFT TO KWATHUTHU, PROCEED TO NKONJANE LOADING AND OFF LOADING ALONG THE ROAD, AND
TURN BACK TO P700, TURN LEFT TO NTABANKULU RESERVE LOADING AND OFF LOADING ALONG THE ROAD. TURN BACK TO P700 PROCEED TO
DINDI RESERVE WITH P700 LOADING AND OFF LOADING ALONG THE ROAD, TURN RIGHT WITH D1702 TO NJOMELWANE RESERVE LOADING AND OFF
LOADING ALONG THE ROAD AND TURN BACK TO P700 PROCEED AND PASS NHLUNGWANE HIGH SCHOOL TURN LEFT TO ZILULWANE RESERVE
LOADING ALONG THE ROAD AND BACK TO P700 PROCEED AND TURN RIGHT WITH D1733 TO NOULWANE RESERVE LOADING AND OFF
LOADING ALONG THE ROAD AND BACK TO P700 PROCEED AND TURN LEFT WITH HLUSHWANA PRIMARY SCHOOL TO BHEKIMBAZO RESERVE AND
BACK TO ULUNDI-PLAZA TAXI RANK USING THE SAME ROUTE. BACK TO ULUNDI-PLAZA TAXI RANK USING THE SAME ROUTE

12.15 KZPRERC2797716 - ULUNDI TO OKHUKHO (LOCAL)

FROM ULUNDI PLAZA TAXI RANK TURN RIGHT TO JOIN PRINCESS MAGOGO STREET, AND TURN LEFT TO JOIN KING DINIZULU HIGHWAY AND TURN LEFT TO KING CETSHWAYO\P700 PASS MGABABA RESERVE LOADING AND OFF LOADING ALONG THE ROAD PROCEED TO OKHUKHO MINE AND TURN BACK TO ULUNDI PLAZA TAXI RANK USING THE SAME ROUTE.

12.16

KZPRERC2797765 - ULUNDI TO DUMANENI (LOCAL) FROM ULUNDI PLAZA TAXI RANK TURN RIGHT TO JOIN PRINCESS MAGOGO STREET AND TURN LEFT TO KING CETSHWAYO\P700 AND TURN RIGHT TO DUMANENI RESERVE LOADING AND OFF LOADING ALONG THE ROAD PASS TSHENILOLWAZI SCHOOL PROCEED TO DUMANENI AND PASS KWAMAYISE STORE AND PROCEED TO EKUJULENI SCHOOL AND TURN BACK TO ULUNDI-PLAZA TAXI RANK USING THE SAME ROUTE

12.17 KZPRERC2797814 - ULUNDI TO HLOPHEKHULU (LOCAL)

FROM ULUNDI-PLAZA TAXI RANK TURN RIGHT TO PRINCESS MAGOGO STREET AND TURN LEFT TO KING DINIZULU HIGHWAY AND TURN LEFT TO KING CETSHWAYO AND TURN LEFT WITH D1700 PROCEED TO HLOPHEKHULU TURN RIGHT TO D1715 PASS KWAGIJIMA STORE AND TURN BACK AND TURN BACK AND TURN BACK AT HLOPHEKHULU RESERVE AND TURN BACK TO ULUNDI-PLAZA TAXI RANK USING THE SAME ROUTE.

12.18

KZPRERC2797863 - ULUNDI TO KWACEZA (LOCAL)
FROM ULUNDI PLAZA TAXI RANK ASSOCIATION TURN RIGHT TO JOIN PRINCESS MAGOGO STREET AND TURN RIGHT TO JOIN KING DINUZULU
HIGHWAY PROCEED TO JOIN P522,PROCEED TO MADAKA RESERVE LOADING AND OFF LOADING ALONG THE ROAD, PROCEED TO NDINDE RESERVE
LOADING AND OFF LOADING ALONG THE ROAD, PROCEED TO MAME RESERVE, LOADING AND OFF LOADING ALONG THE ROAD PROCEED WITH
P52/R66 AND TURN LEFT WITH P487 TO KWACEZA PROCEED TO PHANGODE RESERVE LOADING AND OFF LOADIND ALONG THE ROAD, PROCEED
TO EZIMFABENI RESERVE LOADING AND OFF LOADING ALONG THE ROAD, PROCEED ROAD, PROCEED TO DAMBA RESERVE LOADING AND OFF LOADING ALONG THE ROAD, PROCEED TO MILONGA RESERVE LOADING AND OFF LOADING AND HOSPITAL AND TURN BACK TO CEZA HOSPITAL, PROCEED TO MPHONGOZINI SCHOOL LOADING AND OFF LOADING ALONG THE ROAD AND BACK TO ULUNDI PLAZA TAXI RANK USING THE SAME ROUTE.

12.19

KZPRERC2797912 - ULUNDI TO ISITETEMUN IDLEBE (LOCAL)
FROM ULUNDI-TAXI RANK AND TURN RIGHT TO JOIN PRINCESS MAGOGO STREET AND TURN RIGHT TO JOIN KING DINIZULU HIGHWAY AND TURN
LEFT TO JOIN P244 AND PROCEED PASS NKONJENI AREA, AND PROCEED TO MHLAHLANE RESERVE AND TURN RIGHT TO JOIN P704 PROCEED TO
KWAMAHLEZA RESERVE AND TURN RIGHT TO JOIN 2292, PROCEED TO GOQO RESERVE, PROCEED TO KWANGENETSHENI RESERVE AND TURN BACK
TO JOIN P704, PROCEED AND PASS IDLEBE STORE AND TURN RIGHT TO D1718, PASS IDLEBE SCHOOL AND TURN RIGHT WITH 2293 PROCEED TO
OGODWENI RESERVE PROCEED TO D1718 AND TURN RIGHT WITH P704 PASS MWELASE PRIMARY SCHOOL PROCEED TO MLOVU RESERVE AND
TURN BACK WITH P704 AND TURN RIGHT WITH D1719 TO ISITETEMU RESERVE LOADING AND OFF LOADING ALONG THE ROAD AND TURN BACK TO
ULUNDI -PLAZA TAXI RANK USING THE SAME ROUTE.

12.20 KZPRERC2797961 - ULUNDI TO OSUTHU (LOCAL)

TO FROM ULUNDI PLAZA TAXI RANK TURN RIGHT TO JOIN PRINCESS MAGOGO STREET AND TURN RIGHT TO JOIN KING DINIZULU HIGHWAY PROCEED TO P522 PASS NDINDE RESERVE PROCEED PASS KWAMAME TURN LEFT WITH D1820 TO OSUTU RESERVE LOADING AND OFF LOADING ALONG THE ROAD PROCEED PASS SONKESHANA PRIMARY SCHOOL LOADING AND OFF LOADING ALONG THE ROAD ,PROCEED AND PASS OSUTHU SCHOOL LOADING AND OFF LOADING ALONG THE ROAD PROCEED AND PASS QUEEN KAMSWELI SCHOOL LOADING AND OFF LOADING ALONG THE ROAD AND PROCEED TO OSUTHU TAXI RANK LOADING AND OFF LOADING ALONG THE ROAD AND TURN BACK TO ULUNDI PLAZA TAXI RANK USING THE SAME ROUTE

12.21

KZPRERC2798010 - ULUNDI TO ESIGODIPHOLA (LOCAL)
FROM ULUNDI PLAZA TAXI RANK AND TURN RIGHT TO JOIN PRINCESS MAGOGO STREET AND TURN LEFT TO JOIN KING DINIZULU HIGHWAY AND
TURN RIGHT TO JOIN R34 LOADING AND OFF LOADING ALONG THE ROAD PROCEED AND PASS MAKHOSINI RESERVE AND TURN RIGHT TO
LANDULWAZI PRIMARY SCHOOL AND PROCEED TO ESIGODIPHOLA RESERVE LOADING AND OFF LOADING ALONG THE ROAD, PROCEED AND PASS
LANDULWAZI PRIMARY SCHOOL LOADING AND OFF LOADING ALONG THE ROAD AND TURN BACK TO ULUNDI PLAZA TAXI RANK USING THE SAME ROUTE DETAILED

KZPRERC2798059 - ULUNDI TO DENNY DALTON (LOCAL) FROM ULUNDI PLAZA TAXI RANK AND TURN RIGHT TO JOIN PRINCESS MAGOGO STREET AND TURN LEFT TO JOIN KING DINIZULU HIGHWAY PROCEED TO ULUNDI 19 WITH P52 AND TURN HIGHT TO JOIN PHINCESS MAGGIGS STREET AND TURN LEFT TO JOIN KING DINIZULU HIGHWAY
PROCEED TO ULUNDI 19 WITH P52 AND TURN RIGHT TO JOIN R34, PROCEED TO EMAKHOSINI RESERVE LOADING AND OFF LOADING ALLONG THE
PROCEED AND CROSS MAPHOMA BRIDGE PASS MPOFAZANA CRÈCHE PROCEED TO P47 AND TURN RIGHT TO DENNY DALTON PASS MDUMEZWENI
STORE LOADING AND OFF LOADING ALONG THE ROAD PROCEED AND TURN RIGHT WITH PASS BUHLEBELANGA SCHOOL LOADING AND OFF
LOADING ALONG THE ROAD AND TURN LEFT PASS MPUNGAMHLOPHE POLICE STATION LOADING AND OFF LOADING ALONG THE ROAD PASS
PENTECOSTAL CHURCH LOADING AND OFF LOADING ALONG THE ROAD PROCEED WITH D 3142 LOADING AND OFF LOADING ALONG THE ROAD AND TURN LEFT WITH D 3144 PROCEED TO EZIBOMVU RESERVE AND TURN BACK TO ULUNDI-PLAZA TAXI RANK USING THE SAME ROUTE

12.23

KZPRERC2798108 - ULUNDI TO BABANANGO (LOCAL DISTANCE)
FROM ULUNDI – PLAZA TAXI RANK AND TURN RIGHT TO JOIN PRINCESS MAGOGO STREET AND TURN LEFT TO JOIN KING DINIZULU HIGHWAY, AND
PROCEED TO ULUNDI 19 WITH R 66 TO JOIN R34 PASS EMAKHOSINI RESERVE AND TURN LEFT TO BABANANGO RESERVE WITH P432 LOADING AND
OFF LOADING ALONG THE ROAD PROCEED WITH P432 TO BABANAGO PASS KONINGSDAL FARM PROCEED AND CROSS MPEMBENI BRIDGE
PROCEED TO P250,LOADING AND OFF LOADING ALONG THE ROAD TURN RIGHT TO JOIN P48 PROCEED TO BABANANGO LOADING AND OFF LOADING ALONG THE ROAD, PASS BABANANGO VILLAGE PROCEED TO BABANANGO TAXI RANK AND TURN BACK TO ULUNDI -PLAZA TAXI RANK USING THE

KZPRERC2798157 - ULUNDI VIA KWACEZA TO VRYHEID (LONG DISTANCE) 12.24

FROM ULUNDI-PLAZA TAXI RANK TURN RIGHT TO JOIN PRINCESS MAGOGO STREET AND TURN RIGHT TO JOIN KING DINIZULU HIGHWAY PROCEED TO JOIN P522, PROCEED TO MADAKA RESERVE LOADING AND OFF LOADING ALONG THE ROAD, PROCEED TO NDINDE RESERVE LOADING AND OFF LOADING ALONG THE ROAD, PROCEED TO MAME RESERVE, LOADING AND OFF LOADING ALONG THE ROAD PROCEED WITH P522\ R66 AND TURN LOADING ALONG THE HOAD, PROCEED TO MAME RESERVE, LOADING AND OFF LOADING ALONG THE HOAD PROCEED WITH PS221 466 AND TURN LEFT TO KWA-CEZA PROCEED TO PHANGODE RESERVE, LOADING AND OFF LOADING ALONG THE ROAD, PROCEED TO EZIMFABENI RESERVE, LOADING AND OFF LOADING ALONG THE ROAD, PROCEED TO DAMBA RESERVE LOADING ALONG THE ROAD, PROCEED TO DAMBA RESERVE LOADING AND OFF LOADING ALONG THE ROAD, PROCEED TO NHLONGA RESERVE LOADING AND OFF LOADING ALONG THE ROAD, PROCEED TO KWA-BRUSH RESERVE LOADING AND OFF LOADING AND TURN BACK TO KWADUVELA USING THE SAME ROUTE.

12.25



LGKZNG33-2022-NOV REGION: ALL

12.26	KZPRERC2798304 - ULUNDI TO DUNDEE (LONG DISTANCE) FROM ULUNDI TAXI RANK TURN RIGHT TO JOIN PRINCESS MAGOGO AND TURN LEFT TO JOIN KING DINIZULU HIGHWAY JOIN R66, PROCEED TO ULUNDII9 AND TURN RIGHT TO JOIN R34 PROCEED AND TURN LEFT TO JOIN R33, TURN LEFT AND PROCEED WITH R33 TO DUNDEE AND TURN RIGHT TAXI RANK. OFFLOAD AND LOAD PASSENGERS BACK TO ULUNDI USING THE SAME ROUTE.	
12.27	KZPRERC2798353 - ULUNDI TO NEWCASTLE (LONG DISTANCE) FROM ULUNDI PLAZA TAXI RANK TURN RIGHT TO JOIN PRINCESS MAGOGO TURN LEFT TO JOIN KING DINUZULU HIGHWAY JOIN R66 TURN RIGHT TO JOIN R34 PROCEED AND TURN LEFT TO JOIN R 33 AND TURN LEFT PROCEED AND TURN RIGHT AT BLOOD RIVER INTERSECTION, PROCEED TURN LEFT TO JOIN P483 TURN LEFT TO JOIN N11 TURN RIGHT TO JOIN ALLEN STREET JOIN MURCHISON STREET AND TURN TO NEWCASTLE TAXI RANK USING VOORTREKKER STREET DROP PASSENGERS, PICK UP PASSENGERS AND RETURN TO ULUNDI USING THE SAME ROUTE.	
12.28	KZPRERC2798402 - ULUNDI TO LADYSMITH (LONG DISTANCE) FROM ULUNDI TAXI RANK TURN RIGHT TO JOIN PRINCESS MAGOGO STREET, TURN LEFT TO JOIN KING DINUZULU HIGHWAY, PROCEED TO ULUNDI 19 TURN RIGHT TO JOIN R34, PROCEED TO R33, PROCEED TO DUNDEE PROCEED TO R602, PROCEED TO N11 BECOMING NEWCASTLE ROAD, PROCEED TO LADYSMITH TAXI RANK ON QUEEN STREET OFF LOADING AND LOADING AND BACK TO ULUNDI USING THE SAME ROUTE.	
12.29	KZPRERC2798206 - ULUNDI VIA KWADUVELA TO JOHANNESBURG (LONG DISTANCE) FROM ULUNDI TAXI RANK TURN RIGHT TO JOIN PRINCESS MAGOGO STREET AND TURN RIGHT TO JOIN KING DINIZULU HIGHWAY AND TURN LEFT TO JOIN P522 PROCEED TO MADAKA RESERVE, PROCEED TO MAME RESERVE, PROCEED WITH P522YR66 AND TURN LEFT TO P487 TO KWACEZA PROCEED TO PHANGODE RESERVE, PROCEED TO EZIMFABENI RESERVE, PROCEED TO DLABANE RESERVE PROCEED, TO DAMBA RESERVE PROCEED TO NHLONGA RESERVE, PROCEED TO KWABRUSH RESERVE, TURN WITH D1722 TO RESERVE, PROCEED TO KWADUVELA RESERVE PROCEED TO THULASIZWEVCZA HOSPITAL, PROCEED TO MHONGOZINI SCHOOL PROCEED TO WADUVELA LOADING PROCEED TO P487, TURN RIGHT TO JOIN R34, AND TURN RIGHT TOWARDS VRYHEID, AND TURN LEFT TO JOIN R33 TURN RIGHT PROCEED TO JOIN N11 PROCEED TO VOLKRUST PROCEED TO R23, PROCEED TO N3, PROCEED TO M2 PROCEED TO JOIN RISSIK STREET PROCEED TO PARK CITY RANK, LOADING AND LOFE LOADING ALONG THE ROAD AND TURN BACK TO ILLUNDI LUSING THE SAME ROUTE.	



LGKZNG33-2022-NOV

1)	Application Number: APP0143016	2)	Gazette Number: LGKZNG33-2022-NOV
	Applicant: KM MNYANDU	4)	Applicant Address:
	ID NO. 5207015219088 Association: MAHLABATHINI-ULUNDI TRANS. ASSOCIATION		P.O. BOX 508 MAHLABATHINI
5)	Existing Licence Holder: NOT APPLICABLE	6)	3865 Existing Licence Holder Address:
	ID NO. NOT APPLICABLE	6)	NOT APPLICABLE
,	Type of application: ADD AUTHORISATIONS/ROUTES	8)	Operating Licence Number: LGKZN0803000917
-,	Vehicle Type: MINIBUS	10)	1 X 15 (SEATED) + 0 (STANDING)
	Region: ZULULAND		
12.1	KZPRERC2797030 - ULUNDI TO MABEDLANA (LOCAL) FROM ULUNDI PLAZA TAXI RANK TURN RIGHT TO JOIN PRINCESS MAGOGC GUMEDE STREET WHICH BECOMES UMKHULUTSHANE STREET AND TURN LOADING AND OFFLOADING ALONG THE ROAD, TURN RIGHT ON THE RESE OFFLOADING ALONG THE ROAD AND TURN BACK TO ULUNDI PLAZA TAXI R	TO JOIN RVOIR TA	P734 ROAD TO NDLOVANE HIGH SCHOOL ROAD.GO STRAIGHT, ANKS TOWARDS MHLAHLANE RESERVE LOADING AND
12.2	KZPRERC2797079 - ULUNDI TO MKHAZANA (LOCAL) FROM ULUNDI PLAZA TAXI RANK TURN RIGHT TO JOIN PRINCESS MAGOGO LOADING ALONG THE ROAD STRAIGHT AND PASS MAQHINGA HIGH SCHOOL BACK TOWARDS WHITE UMFOLOZI BRIDGE TOWARDS KWAMJIBHA RESER' ROUTE.	L TURN I	RIGHT TOWARDS GODLUMKHONTO PRIMARY SCHOOL AND TURN
12.3	KZPRERC2797128 - ULUNDI TO UNIT A (LOCAL) FROM ULUNDI PLAZA TAXI RANK TURN RIGHT TO JOIN PRINCESS MAGOGO MNYAMANA ROAD TURN LEFT TO JOIN MFOLOZI STREET AND TURN BACK		
12.4	KZPRERC2797177 - ULUNDI TO UNIT C & D (LOCAL) FROM ULUNDI PLAZA TAXI RANK TURN RIGHT TO JOIN PRINCESS MAGOGO PASS UNIT C LOADING AND OFF LOADING ALONG THE ROAD PASS, PRINCE SECTION D AND TURN LEFT TO JOIN DR. DENNIS MADIDE STREET PROCEE THE ROAD TURN RIGHT TO JON F.T MDLALOSE STREET LOADING AND OFF USING THE SAME ROUTE.	E DABULA DING TO	AMANZI SCHOOL TURN RIGHT TO JOIN KING SHAKA STREET TO EMTHONJANENI STREET LOADING AND OFF LOADING ALONG
12.5	KZPRERC2797226 - ULUNDI TO MASHONA (LOCAL) FROM ULUNDI PLAZA TAXI RANK TURN RIGHT TO JOIN PRINCESS MAGOGO LOADING ALONG THE ROAD, PASS MAHLABATHINI PRIMARY SCHOOL TURN PROCEED TO ST. FRANCIS HOSPITAL AND TURN BACK TO ULUNDI PLAZA T	N RIGHT	TO JOIN P702 LOADING AND OFF LOADING ALONG THE ROAD
12.6	KZPRERC2797275 - ULUNDI TO NKONJENI (LOCAL) FROM ULUNDI PLAZA TAXI RANK TURN RIGHT TO JOIN PRINCESS MAGOGO JOIN P244·MAYIWANE-MASHONA JUNCTION TURN RIGHT WITH D1721 TO NI PROCEED TO KWAPHINDANGENE RESERVE LOADING AND OFF LOADING A LOADING ALONG THE ROAD, PROCEED WITH D1717 TO VEZUNYAWO AND RANK USING THE SAME ROUTE.	KONJENI LONG TH	HOSPITAL LOADING AND OFF LOADING ALONG THE ROAD HE ROAD, PROCEED TO KWANGILAZI STORE LOADING AND OFF
12.7	KZPRERC2797324 - ULUNDI TO NHLAZATSHE (LOCAL) FROM ULUNDI PLAZA TAXI RANK TURN RIGHT TO JOIN PRINCESS MAGOGG LEFT WITH P244 PROCEED TO MHLAHLANE RESERVE LOADING AND OFF LO NHLAZATSHE RESERVE LOADING AND OFF LOADING ALONG THE ROAD AN	OADING A	ALONG THE ROAD, PASS THWASANE HIGH SCHOOL PROCEED TO
12.8	KZPRERC2797373 - ULUNDI TO XOLO \ LOMO (LOCAL) FROM ULUNDI PLAZA TAXI RANK TURN RIGHT TO JOIN PRINCESS MAGOGC RIGHT TO JOIN P702 PROCEED AND PASS MASHONA, PASS ST FRANSIS, P/ ROAD AND PROCEED TO XOLO LOADING AND OFF LOADING ALONG THE R ALONG THE ROAD AND TURN LEFT TO XASANA RESERVE LOADING AND OF LOMO RESERVE LOADING AND OFF LOADING ALONG THE ROAD ,PROCEED PROCEED WITH P702 AND PASS LOMO CLINIC LOADING AND OFF LOADING WITHP702 LOADING AND OFF LOADING ALONG THE ROAD AND TURN BACK	ASS KWA ROAD PR FF LOADI D TO ISIPI ALONG	NUTHELA RESERVE, LOADING AND OFF LOADING ALONG THE OCEED TO ISPHIVA RESERVELLOMO LOADING AND OFF LOADING NG ALONG THE ROAD.AND TURN BACK TO P702 PROCEED TO HIVA RESERVE LOADING AND OFF LOADING ALONG THE ROAD THE ROAD AND PASS MTHUNZIWOXOLO SCHOOL PROCEED
12.9	KZPRERC2797422 - ULUNDI TO NTANDAKUWELA (LOCAL). FROM ULUNDI PLAZA TAXI RANK TURN RIGHT TO JOIN PRINCESS MAGOGO RIGHT TO JOIN P702 AND PROCEED TO NTANDAKUWELA RESERVE LOADING RESERVE LOADING AND OFF LOADING ALONG THE ROAD, PROCEED TO SA ALONG THE ROAD AND TURN BACK TO ULUNDI –PLAZA TAXI RANK USING T	IG AND C	OFF LOADING ALONG THE ROAD, PROCEED TO MANEKWANE NE RESERVE LOADING AND OFF LOADING AND OFF LOADING
12.10	KZPRERC2797471 - ULUNDI TO WELA (LOCAL) FROM ULUNDI-PLAZA TAXI RANK TURN RIGHT TO JOIN PRINCESS MAGOOG WITH P702 AND TURN RIGHT TO WELA RESERVE LOADING AND OFF LOADI WITH SAME ROUTE TO ULUNDI-PLAZA TAXI RANK.		
12.11	KZPRERC2797520 - ULUNDI TO ZONDELA (LOCAL) FROM ULUNDI – PLAZA TAXI RANK TURN LEFT TO JOIN PRINCESS MAGOGO JOIN KING MPANDE STREET, PASS KING MAGEBA PUBLIC SCHOOL AND BA		
12.12	KZPRERC2797569 - ULUNDI TO THOKOZA (LOCAL) FROM ULUNDI – PLAZA TAXI RANK TURN RIGHT TO JOIN PRINCESS MAGOG KING CETSHWAYO HIGHWAYP700 TURN RIGHT TOWARDS THENGISANGAY LOADING ALONG THE ROAD PROCEED TO THOKOZA RESERVE AND RETUR	E PRIMA	RY SCHOOL AND PASS THOKOZA STORE LOADING AND OFF
12.13	KZPRERC2797618 - ULUNDI TO EZIHLABENI (LOCAL) FROM ULUNDI-PLAZA TAXI RANK TURN RIGHT TO JOIN PRINCESS MAGOGO JOIN KING CETSHWAYO\P700 PASS ONDINI MUSEUM TURN LEFT TO NDAYI ULUNDI PLAZA TAXI RANK WITH SAME ROUTE.	STREET NI AND B	T AND TURN LEFT TO JOIN KING DINIZULU AND TURN LEFT TO ACK TO JOIN P700 TOWARDS EZIHLABENI RESERVE AND BACK TO



LGKZNG33-2022-NOV

REGION: ALL

KZPRERC2797667 - ULUNDI TO NHLUNGWANE (LOCAL)
FROM ULUNDI - PLAZA TAXI RANK TURN RIGHT TO JOIN PRINCESS MAGOGO AND TURN LEFT TO JOIN KING CETSHWAYO HIGHWAY \P700 PASS
NQUNQE PRIMARY SCHOOL, PASS MLABA TRIBAL AUTHORITY SCHOOL, TURN LEFT TO NTILINGWE RESERVE LOADING AND OFF LOADING ALONG
THE ROAD AND TURN BACK TO P700 TURN LEFT TO KWATHUTHU, PROCEED TO NKONJANE LOADING AND OFF LOADING ALONG THE ROAD, AND
TURN BACK TO P700, TURN LEFT TO NTABANKULU RESERVE LOADING AND OFF LOADING ALONG THE ROAD. TURN BACK TO P700 PROCEED TO
DINDI RESERVE WITH P700 LOADING AND OFF LOADING ALONG THE ROAD ,TURN RIGHT WITH D1702 TO NJOMELWANE RESERVE LOADING AND OFF
LOADING ALONG THE ROAD AND TURN BACK TO P700 PROCEED AND PASS NHLUNGWANE HIGH SCHOOL TURN LEFT TO ZILULWANE RESERVE
LOADING ALONG THE ROAD AND BACK TO P700 PROCEED AND TURN RIGHT WITH D1733 TO NOULWANE RESERVE LOADING AND OFF
LOADING ALONG THE ROAD AND BACK TO P700 PROCEED AND TURN LEFT WITH HLUSHWANA PRIMARY SCHOOL TO BHEKIMBAZO RESERVE AND
BACK TO ULUNDI-PLAZA TAXI RANK USING THE SAME ROUTE. 12.14

12.15 KZPRERC2797716 - ULUNDI TO OKHUKHO (LOCAL)

BACK TO ULUNDI-PLAZA TAXI RANK USING THE SAME ROUTE

FROM ULUNDI PLAZA TAXI RANK TURN RIGHT TO JOIN PRINCESS MAGOGO STREET, AND TURN LEFT TO JOIN KING DINIZULU HIGHWAY AND TURN LEFT TO KING CETSHWAYO\P700 PASS MGABABA RESERVE LOADING AND OFF LOADING ALONG THE ROAD PROCEED TO OKHUKHO MINE AND TURN BACK TO ULUNDI PLAZA TAXI RANK USING THE SAME ROUTE.

12.16

KZPRERC2797765 - ULUNDI TO DUMANENI (LOCAL) FROM ULUNDI PLAZA TAXI RANK TURN RIGHT TO JOIN PRINCESS MAGOGO STREET AND TURN LEFT TO KING CETSHWAYO\P700 AND TURN RIGHT TO DUMANENI RESERVE LOADING AND OFF LOADING ALONG THE ROAD PASS TSHENILOLWAZI SCHOOL PROCEED TO DUMANENI AND PASS KWAMAYISE STORE AND PROCEED TO EKUJULENI SCHOOL AND TURN BACK TO ULUNDI-PLAZA TAXI RANK USING THE SAME ROUTE

KZPRERC2797814 - ULUNDI TO HLOPHEKHULU (LOCAL) 12.17

FROM ULUNDI-PLAZA TAXI RANK TURN RIGHT TO PRINCESS MAGOGO STREET AND TURN LEFT TO KING DINIZULU HIGHWAY AND TURN LEFT TO KING CETSHWAYO AND TURN LEFT WITH D1700 PROCEED TO HLOPHEKHULU TURN RIGHT TO D1715 PASS KWAGIJIMA STORE AND TURN BACK AND TURN BACK AT HLOPHEKHULU RESERVE AND TURN BACK TO ULUNDI-PLAZA TAXI RANK USING THE SAME ROUTE.

12.18

KZPRERC2797863 - ULUNDI TO KWACEZA (LOCAL)
FROM ULUNDI PLAZA TAXI RANK ASSOCIATION TURN RIGHT TO JOIN PRINCESS MAGOGO STREET AND TURN RIGHT TO JOIN KING DINUZULU
HIGHWAY PROCEED TO JOIN P522,PROCEED TO MADAKA RESERVE LOADING AND OFF LOADING ALONG THE ROAD, PROCEED TO NDINDE RESERVE
LOADING AND OFF LOADING ALONG THE ROAD, PROCEED TO MAME RESERVE, LOADING AND OFF LOADING ALONG THE ROAD PROCEED WITH
P52/R66 AND TURN LEFT WITH P487 TO KWACEZA PROCEED TO PHANGODE RESERVE LOADING AND OFF LOADIND ALONG THE ROAD, PROCEED
TO EZIMFABENI RESERVE LOADING AND OFF LOADING ALONG THE ROAD, PROCEED ROAD, PROCEED TO DAMBA RESERVE LOADING AND OFF LOADING ALONG THE ROAD, PROCEED TO MILONGA RESERVE LOADING AND OFF LOADING AND HOSPITAL AND TURN BACK TO CEZA HOSPITAL, PROCEED TO MPHONGOZINI SCHOOL LOADING AND OFF LOADING ALONG THE ROAD AND BACK TO ULUNDI PLAZA TAXI RANK USING THE SAME ROUTE.

12.19

KZPRERC2797912 - ULUNDI TO ISITETEMUN IDLEBE (LOCAL)
FROM ULUNDI-TAXI RANK AND TURN RIGHT TO JOIN PRINCESS MAGOGO STREET AND TURN RIGHT TO JOIN KING DINIZULU HIGHWAY AND TURN
LEFT TO JOIN P244 AND PROCEED PASS NKONJENI AREA, AND PROCEED TO MHLAHLANE RESERVE AND TURN RIGHT TO JOIN P704 PROCEED TO
KWAMAHLEZA RESERVE AND TURN RIGHT TO JOIN 2292, PROCEED TO GOQO RESERVE, PROCEED TO KWANGENETSHENI RESERVE AND TURN BACK
TO JOIN P704, PROCEED AND PASS IDLEBE STORE AND TURN RIGHT TO D1718, PASS IDLEBE SCHOOL AND TURN RIGHT WITH 2293 PROCEED TO
OGODWENI RESERVE PROCEED TO D1718 AND TURN RIGHT WITH P704 PASS MWELASE PRIMARY SCHOOL PROCEED TO MLOVU RESERVE AND
TURN BACK WITH P704 AND TURN RIGHT WITH D1719 TO ISITETEMU RESERVE LOADING AND OFF LOADING ALONG THE ROAD AND TURN BACK TO
ULUNDI -PLAZA TAXI RANK USING THE SAME ROUTE.

12.20 KZPRERC2797961 - ULUNDI TO OSUTHU (LOCAL)

TO FROM ULUNDI PLAZA TAXI RANK TURN RIGHT TO JOIN PRINCESS MAGOGO STREET AND TURN RIGHT TO JOIN KING DINIZULU HIGHWAY PROCEED TO P522 PASS NDINDE RESERVE PROCEED PASS KWAMAME TURN LEFT WITH D1820 TO OSUTU RESERVE LOADING AND OFF LOADING ALONG THE ROAD PROCEED PASS SONKESHANA PRIMARY SCHOOL LOADING AND OFF LOADING ALONG THE ROAD ,PROCEED AND PASS OSUTHU SCHOOL LOADING AND OFF LOADING ALONG THE ROAD PROCEED AND PASS QUEEN KAMSWELI SCHOOL LOADING AND OFF LOADING ALONG THE ROAD AND PROCEED TO OSUTHU TAXI RANK LOADING AND OFF LOADING ALONG THE ROAD AND TURN BACK TO ULUNDI PLAZA TAXI RANK USING THE SAME ROUTE

12.21

KZPRERC2798010 - ULUNDI TO ESIGODIPHOLA (LOCAL)
FROM ULUNDI PLAZA TAXI RANK AND TURN RIGHT TO JOIN PRINCESS MAGOGO STREET AND TURN LEFT TO JOIN KING DINIZULU HIGHWAY AND
TURN RIGHT TO JOIN R34 LOADING AND OFF LOADING ALONG THE ROAD PROCEED AND PASS MAKHOSINI RESERVE AND TURN RIGHT TO
LANDULWAZI PRIMARY SCHOOL AND PROCEED TO ESIGODIPHOLA RESERVE LOADING AND OFF LOADING ALONG THE ROAD, PROCEED AND PASS
LANDULWAZI PRIMARY SCHOOL LOADING AND OFF LOADING ALONG THE ROAD AND TURN BACK TO ULUNDI PLAZA TAXI RANK USING THE SAME ROUTE DETAILED

KZPRERC2798059 - ULUNDI TO DENNY DALTON (LOCAL) FROM ULUNDI PLAZA TAXI RANK AND TURN RIGHT TO JOIN PRINCESS MAGOGO STREET AND TURN LEFT TO JOIN KING DINIZULU HIGHWAY PROCEED TO ULUNDI 19 WITH P52 AND TURN HIGHT TO JOIN PHINCESS MAGGIGS STREET AND TURN LEFT TO JOIN KING DINIZULU HIGHWAY
PROCEED TO ULUNDI 19 WITH P52 AND TURN RIGHT TO JOIN R34, PROCEED TO EMAKHOSINI RESERVE LOADING AND OFF LOADING ALLONG THE
PROCEED AND CROSS MAPHOMA BRIDGE PASS MPOFAZANA CRÈCHE PROCEED TO P47 AND TURN RIGHT TO DENNY DALTON PASS MDUMEZWENI
STORE LOADING AND OFF LOADING ALONG THE ROAD PROCEED AND TURN RIGHT WITH PASS BUHLEBELANGA SCHOOL LOADING AND OFF
LOADING ALONG THE ROAD AND TURN LEFT PASS MPUNGAMHLOPHE POLICE STATION LOADING AND OFF LOADING ALONG THE ROAD PASS
PENTECOSTAL CHURCH LOADING AND OFF LOADING ALONG THE ROAD PROCEED WITH D 3142 LOADING AND OFF LOADING ALONG THE ROAD AND TURN LEFT WITH D 3144 PROCEED TO EZIBOMVU RESERVE AND TURN BACK TO ULUNDI-PLAZA TAXI RANK USING THE SAME ROUTE

12.23

KZPRERC2798108 - ULUNDI TO BABANANGO (LOCAL DISTANCE)
FROM ULUNDI – PLAZA TAXI RANK AND TURN RIGHT TO JOIN PRINCESS MAGOGO STREET AND TURN LEFT TO JOIN KING DINIZULU HIGHWAY, AND
PROCEED TO ULUNDI 19 WITH R 66 TO JOIN R34 PASS EMAKHOSINI RESERVE AND TURN LEFT TO BABANANGO RESERVE WITH P432 LOADING AND
OFF LOADING ALONG THE ROAD PROCEED WITH P432 TO BABANAGO PASS KONINGSDAL FARM PROCEED AND CROSS MPEMBENI BRIDGE
PROCEED TO P250,LOADING AND OFF LOADING ALONG THE ROAD TURN RIGHT TO JOIN P48 PROCEED TO BABANANGO LOADING AND OFF LOADING ALONG THE ROAD, PASS BABANANGO VILLAGE PROCEED TO BABANANGO TAXI RANK AND TURN BACK TO ULUNDI -PLAZA TAXI RANK USING THE

KZPRERC2798157 - ULUNDI VIA KWACEZA TO VRYHEID (LONG DISTANCE) 12.24

FROM ULUNDI-PLAZA TAXI RANK TURN RIGHT TO JOIN PRINCESS MAGOGO STREET AND TURN RIGHT TO JOIN KING DINIZULU HIGHWAY PROCEED TO JOIN P522, PROCEED TO MADAKA RESERVE LOADING AND OFF LOADING ALONG THE ROAD, PROCEED TO NDINDE RESERVE LOADING AND OFF LOADING ALONG THE ROAD, PROCEED TO MAME RESERVE, LOADING AND OFF LOADING ALONG THE ROAD PROCEED WITH P522\ R66 AND TURN LOADING ALONG THE HOAD, PROCEED TO MAME RESERVE, LOADING AND OFF LOADING ALONG THE HOAD PROCEED WITH PS22/466 AND TURN LEFT TO KWA-CEZA PROCEED TO PHANGODE RESERVE, LOADING AND OFF LOADING ALONG THE ROAD, PROCEED TO EZIMFABENI RESERVE, LOADING AND OFF LOADING ALONG THE ROAD, PROCEED TO DAMBA RESERVE LOADING ALONG THE ROAD, PROCEED TO DAMBA RESERVE LOADING AND OFF LOADING ALONG THE ROAD, PROCEED TO NHLONGA RESERVE LOADING AND OFF LOADING ALONG THE ROAD, PROCEED TO KWA-BRUSH RESERVE LOADING AND OFF LOADING AND TURN BACK TO KWADUVELA USING THE SAME ROUTE.

12.25



12.26	KZPRERC2798304 - ULUNDI TO DUNDEE (LONG DISTANCE) FROM ULUNDI TAXI RANK TURN RIGHT TO JOIN PRINCESS MAGOGO AND TURN LEFT TO JOIN KING DINIZULU HIGHWAY JOIN R66, PROCEED TO ULUNDII9 AND TURN RIGHT TO JOIN R34 PROCEED AND TURN LEFT TO JOIN R33, TURN LEFT AND PROCEED WITH R33 TO DUNDEE AND TURN RIGHT TAXI RANK. OFFLOAD AND LOAD PASSENGERS BACK TO ULUNDI USING THE SAME ROUTE.
12.27	KZPRERC2798353 - ULUNDI TO NEWCASTLE (LONG DISTANCE) FROM ULUNDI PLAZA TAXI RANK TURN RIGHT TO JOIN PRINCESS MAGOGO TURN LEFT TO JOIN KING DINUZULU HIGHWAY JOIN R66 TURN RIGHT TO JOIN R34 PROCEED AND TURN LEFT TO JOIN R 33 AND TURN LEFT PROCEED AND TURN RIGHT AT BLOOD RIVER INTERSECTION, PROCEED TURN LEFT TO JOIN P483 TURN LEFT TO JOIN N11 TURN RIGHT TO JOIN ALLEN STREET JOIN MURCHISON STREET AND TURN TO NEWCASTLE TAXI RANK USING VOORTREKKER STREET DROP PASSENGERS, PICK UP PASSENGERS AND RETURN TO ULUNDI USING THE SAME ROUTE.
12.28	KZPRERC2798402 - ULUNDI TO LADYSMITH (LONG DISTANCE) FROM ULUNDI TAXI RANK TURN RIGHT TO JOIN PRINCESS MAGOGO STREET, TURN LEFT TO JOIN KING DINUZULU HIGHWAY, PROCEED TO ULUNDI 19 TURN RIGHT TO JOIN R34, PROCEED TO R33, PROCEED TO DUNDEE PROCEED TO R602, PROCEED TO N11 BECOMING NEWCASTLE ROAD, PROCEED TO LADYSMITH TAXI RANK ON QUEEN STREET OFF LOADING AND LOADING AND BACK TO ULUNDI USING THE SAME ROUTE.
12.29	KZPRERC2798206 - ULUNDI VIA KWADUVELA TO JOHANNESBURG (LONG DISTANCE) FROM ULUNDI TAXI RANK TURN RIGHT TO JOIN PRINCESS MAGGGO STREET AND TURN RIGHT TO JOIN KING DINIZULU HIGHWAY AND TURN LEFT TO JOIN P522 PROCEED TO MADAKA RESERVE, PROCEED TO MAME RESERVE, PROCEED WITH P522/R66 AND TURN LEFT TO P487 TO KWACEZA PROCEED TO PHANGODE RESERVE, PROCEED TO EZIMFABENI RESERVE, PROCEED TO DLABANE RESERVE PROCEED, TO DAMBA RESERVE PROCEED TO NHLONGA RESERVE, PROCEED TO KWABRUSH RESERVE, TURN WITH D1722 TO RESERVE, PROCEED TO KWADUVELA RESERVE PROCEED TO THULASIZWECEZA HOSPITAL, PROCEED TO MHONGOZINI SCHOOL PROCEED TO KWADUVELA LOADING PROCEED TO P487, TURN RIGHT TO JOIN R34, AND TURN RIGHT TOWARDS VRYHEID, AND TURN LEFT TO JOIN R33 TURN RIGHT PROCEED TO JOIN N11 PROCEED TO VOLKRUST PROCEED TO R23, PROCEED TO N3, PROCEED TO M2 PROCEED TO JOIN RISSIK STREET PROCEED TO PARK CITY RANK, LOADING AND OFF LOADING ALONG THE ROAD AND TURN BACK TO ULUNDI USING THE SAME ROUTE.



LGKZNG33-2022-NOV

1)	Application Number: APP0143018	2)	Gazette Number: LGKZNG33-2022-NOV
3)	Applicant: MS NDWANDWE ID NO. 7505065628084 Association: MAHLABATHINI-ULUNDI TRANS. ASSOCIATION	4)	Applicant Address: P.O BOX 284 CEZA 3866
5)	Existing Licence Holder: NOT APPLICABLE ID NO. NOT APPLICABLE	6)	Existing Licence Holder Address: NOT APPLICABLE
7)	Type of application: ADD AUTHORISATIONS/ROUTES	8)	Operating Licence Number: LGKZN0803000101
9)	Vehicle Type: MINIBUS	10)	1 X 13 (SEATED) + 0 (STANDING)
11)	Region: ZULULAND		
12.1	KZPRERC2797030 - ULUNDI TO MABEDLANA (LOCAL) FROM ULUNDI PLAZA TAXI RANK TURN RIGHT TO JOIN PRINCESS MAGOGG GUMEDE STREET WHICH BECOMES UMKHULUTSHANE STREET AND TURN LOADING AND OFFLOADING ALONG THE ROAD, TURN RIGHT ON THE RESE OFFLOADING ALONG THE ROAD AND TURN BACK TO ULUNDI PLAZA TAXI R	TO JOIN RVOIR T	P734 ROAD TO NDLOVANE HIGH SCHOOL ROAD.GO STRAIGHT, ANKS TOWARDS MHLAHLANE RESERVE LOADING AND
12.2	KZPRERC2797079 - ULUNDI TO MKHAZANA (LOCAL) FROM ULUNDI PLAZA TAXI RANK TURN RIGHT TO JOIN PRINCESS MAGOGC LOADING ALONG THE ROAD STRAIGHT AND PASS MAQHINGA HIGH SCHOC BACK TOWARDS WHITE UMFOLOZI BRIDGE TOWARDS KWAMJIBHA RESER' ROUTE.	L TURN	RIGHT TOWARDS GODLUMKHONTO PRIMARY SCHOOL AND TURN
12.3	KZPRERC2797128 - ULUNDI TO UNIT A (LOCAL) FROM ULUNDI PLAZA TAXI RANK TURN RIGHT TO JOIN PRINCESS MAGOGO MNYAMANA ROAD TURN LEFT TO JOIN MFOLOZI STREET AND TURN BACK		
12.4	KZPRERC2797177 - ULUNDI TO UNIT C & D (LOCAL) FROM ULUNDI PLAZA TAXI RANK TURN RIGHT TO JOIN PRINCESS MAGOGO PASS UNIT C LOADING AND OFF LOADING ALONG THE ROAD PASS, PRINCE SECTION D AND TURN LEFT TO JOIN DR. DENNIS MADIDE STREET PROCEE THE ROAD TURN RIGHT TO JON F.T MDLALOSE STREET LOADING AND OFF USING THE SAME ROUTE.	E DABULA	AMANZI SCHOOL TURN RIGHT TO JOIN KING SHAKA STREET TO EMTHONJANENI STREET LOADING AND OFF LOADING ALONG
12.5	KZPRERC2797226 - ULUNDI TO MASHONA (LOCAL) FROM ULUNDI PLAZA TAXI RANK TURN RIGHT TO JOIN PRINCESS MAGOGC LOADING ALONG THE ROAD, PASS MAHLABATHINI PRIMARY SCHOOL TURN PROCEED TO ST. FRANCIS HOSPITAL AND TURN BACK TO ULUNDI PLAZA T	N RIGHT	TO JOIN P702 LOADING AND OFF LOADING ALONG THE ROAD
12.6	KZPRERC2797275 - ULUNDI TO NKONJENI (LOCAL) FROM ULUNDI PLAZA TAXI RANK TURN RIGHT TO JOIN PRINCESS MAGOGC JOIN P244/MAYIWANE-MASHONA JUNCTION TURN RIGHT WITH D1721 TO NI PROCEED TO KWAPHINDANGENE RESERVE LOADING AND OFF LOADING A LOADING ALONG THE ROAD, PROCEED WITH D1717 TO VEZUNYAWO AND RANK USING THE SAME ROUTE.	KONJENI LONG TH	HOSPITAL LOADING AND OFF LOADING ALONG THE ROAD HE ROAD, PROCEED TO KWANGILAZI STORE LOADING AND OFF
12.7	KZPRERC2797324 - ULUNDI TO NHLAZATSHE (LOCAL) FROM ULUNDI PLAZA TAXI RANK TURN RIGHT TO JOIN PRINCESS MAGOGG LEFT WITH P244 PROCEED TO MHLAHLANE RESERVE LOADING AND OFF LI NHLAZATSHE RESERVE LOADING AND OFF LOADING ALONG THE ROAD AN	OADING.	ALONG THE ROAD, PASS THWASANE HIGH SCHOOL PROCEED TO
12.8	KZPRERC2797373 - ULUNDI TO XOLO \ LOMO (LOCAL) FROM ULUNDI PLAZA TAXI RANK TURN RIGHT TO JOIN PRINCESS MAGOGC RIGHT TO JOIN P702 PROCEED AND PASS MASHONA, PASS ST FRANSIS, P, ROAD AND PROCEED TO XOLO LOADING AND OFF LOADING ALONG THE R ALONG THE ROAD AND TURN LEFT TO XASANA RESERVE LOADING AND OF LOMO RESERVE LOADING AND OFF LOADING ALONG THE ROAD ,PROCEEL PROCEED WITH P702 AND PASS LOMO CLINIC LOADING AND OFF LOADING WITHP702 LOADING AND OFF LOADING ALONG THE ROAD AND TURN BACK	ASS KWA ROAD PR FF LOADI D TO ISIP G ALONG	NUTHELA RESERVE, LOADING AND OFF LOADING ALONG THE OCEED TO ISPHIVA RESERVELLOMO LOADING AND OFF LOADING ING ALONG THE ROAD.AND TURN BACK TO P702 PROCEED TO HIVA RESERVE LOADING AND OFF LOADING ALONG THE ROAD THE ROAD AND PASS MTHUNZIWOXOLO SCHOOL PROCEED
12.9	KZPRERC2797422 - ULUNDI TO NTANDAKUWELA (LOCAL). FROM ULUNDI PLAZA TAXI RANK TURN RIGHT TO JOIN PRINCESS MAGOGO RIGHT TO JOIN P702 AND PROCEED TO NTANDAKUWELA RESERVE LOADI RESERVE LOADING AND OFF LOADING ALONG THE ROAD, PROCEED TO SA ALONG THE ROAD AND TURN BACK TO ULUNDI –PLAZA TAXI RANK USING T	NG AND C ANGOYAI	OFF LOADING ALONG THE ROAD, PROCEED TO MANEKWANE NE RESERVE LOADING AND OFF LOADING AND OFF LOADING
12.10	KZPRERC2797471 - ULUNDI TO WELA (LOCAL) FROM ULUNDI-PLAZA TAXI RANK TURN RIIGHT TO JOIN PRINCESS MAGOOG WITH P702 AND TURN RIIGHT TO WELA RESERVE LOADING AND OFF LOADI WITH SAME ROUTE TO ULUNDI-PLAZA TAXI RANK.		
12.11	KZPRERC2797520 - ULUNDI TO ZONDELA (LOCAL) FROM ULUNDI – PLAZA TAXI RANK TURN LEFT TO JOIN PRINCESS MAGOGO JOIN KING MPANDE STREET, PASS KING MAGEBA PUBLIC SCHOOL AND BA		
12.12	KZPRERC2797569 - ULUNDI TO THOKOZA (LOCAL) FROM ULUNDI – PLAZA TAXI RANK TURN RIGHT TO JOIN PRINCESS MAGOC KING CETSHWAYO HIGHWAYNP700 TURN RIGHT TOWARDS THENGISANGAY LOADING ALONG THE ROAD PROCEED TO THOKOZA RESERVE AND RETUF	E PRIMA	RY SCHOOL AND PASS THOKOZA STORE LOADING AND OFF
12.13	KZPRERC2797618 - ULUNDI TO EZIHLABENI (LOCAL) FROM ULUNDI-PLAZA TAXI RANK TURN RIGHT TO JOIN PRINCESS MAGOGO JOIN KING CETSHWAYO)-POO PASS ONDINI MUSEUM TURN LEFT TO NDAYI ULUNDI PLAZA TAXI RANK WITH SAME ROUTE.		



LGKZNG33-2022-NOV

REGION: ALL

12.14

KZPRERC2797667 - ULUNDI TO NHLUNGWANE (LOCAL)
FROM ULUNDI - PLAZA TAXI RANK TURN RIGHT TO JOIN PRINCESS MAGOGO AND TURN LEFT TO JOIN KING CETSHWAYO HIGHWAY \P700 PASS
NQUNQE PRIMARY SCHOOL, PASS MLABA TRIBAL AUTHORITY SCHOOL, TURN LEFT TO NTILINGWE RESERVE LOADING AND OFF LOADING ALONG
THE ROAD AND TURN BACK TO P700 TURN LEFT TO KWATHUTHU, PROCEED TO NKONJANE LOADING AND OFF LOADING ALONG THE ROAD, AND
TURN BACK TO P700, TURN LEFT TO NTABANKULU RESERVE LOADING AND OFF LOADING ALONG THE ROAD. TURN BACK TO P700 PROCEED TO
DINDI RESERVE WITH P700 LOADING AND OFF LOADING ALONG THE ROAD, TURN RIGHT WITH D1702 TO NJOMELWANE RESERVE LOADING AND OFF
LOADING ALONG THE ROAD AND TURN BACK TO P700 PROCEED AND PASS NHLUNGWANE HIGH SCHOOL TURN LEFT TO ZILULWANE RESERVE
LOADING ALONG THE ROAD AND BACK TO P700 PROCEED AND TURN RIGHT WITH D1733 TO NOULWANE RESERVE LOADING AND OFF
LOADING ALONG THE ROAD AND BACK TO P700 PROCEED AND TURN LEFT WITH HLUSHWANA PRIMARY SCHOOL TO BHEKIMBAZO RESERVE AND
BACK TO ULUNDI-PLAZA TAXI RANK USING THE SAME ROUTE. BACK TO ULUNDI-PLAZA TAXI RANK USING THE SAME ROUTE

12.15 KZPRERC2797716 - ULUNDI TO OKHUKHO (LOCAL)

FROM ULUNDI PLAZA TAXI RANK TURN RIGHT TO JOIN PRINCESS MAGOGO STREET, AND TURN LEFT TO JOIN KING DINIZULU HIGHWAY AND TURN LEFT TO KING CETSHWAYO\P700 PASS MGABABA RESERVE LOADING AND OFF LOADING ALONG THE ROAD PROCEED TO OKHUKHO MINE AND TURN BACK TO ULUNDI PLAZA TAXI RANK USING THE SAME ROUTE.

12.16

KZPRERC2797765 - ULUNDI TO DUMANENI (LOCAL) FROM ULUNDI PLAZA TAXI RANK TURN RIGHT TO JOIN PRINCESS MAGOGO STREET AND TURN LEFT TO KING CETSHWAYO\P700 AND TURN RIGHT TO DUMANENI RESERVE LOADING AND OFF LOADING ALONG THE ROAD PASS TSHENILOLWAZI SCHOOL PROCEED TO DUMANENI AND PASS KWAMAYISE STORE AND PROCEED TO EKUJULENI SCHOOL AND TURN BACK TO ULUNDI-PLAZA TAXI RANK USING THE SAME ROUTE

KZPRERC2797814 - ULUNDI TO HLOPHEKHULU (LOCAL) 12.17

FROM ULUNDI-PLAZA TAXI RANK TURN RIGHT TO PRINCESS MAGOGO STREET AND TURN LEFT TO KING DINIZULU HIGHWAY AND TURN LEFT TO KING CETSHWAYO AND TURN LEFT WITH D1700 PROCEED TO HLOPHEKHULU TURN RIGHT TO D1715 PASS KWAGIJIMA STORE AND TURN BACK AND TURN BACK AT HLOPHEKHULU RESERVE AND TURN BACK TO ULUNDI-PLAZA TAXI RANK USING THE SAME ROUTE.

12.18

KZPRERC2797863 - ULUNDI TO KWACEZA (LOCAL)
FROM ULUNDI PLAZA TAXI RANK ASSOCIATION TURN RIGHT TO JOIN PRINCESS MAGOGO STREET AND TURN RIGHT TO JOIN KING DINUZULU
HIGHWAY PROCEED TO JOIN P522,PROCEED TO MADAKA RESERVE LOADING AND OFF LOADING ALONG THE ROAD, PROCEED TO NDINDE RESERVE
LOADING AND OFF LOADING ALONG THE ROAD, PROCEED TO MAME RESERVE, LOADING AND OFF LOADING ALONG THE ROAD PROCEED WITH
P52/R66 AND TURN LEFT WITH P487 TO KWACEZA PROCEED TO PHANGODE RESERVE LOADING AND OFF LOADIND ALONG THE ROAD, PROCEED
TO EZIMFABENI RESERVE LOADING AND OFF LOADING ALONG THE ROAD, PROCEED ROAD, PROCEED TO DAMBA RESERVE LOADING AND OFF LOADING ALONG THE ROAD, PROCEED TO MILONGA RESERVE LOADING AND OFF LOADING AND HOSPITAL AND TURN BACK TO CEZA HOSPITAL, PROCEED TO MPHONGOZINI SCHOOL LOADING AND OFF LOADING ALONG THE ROAD AND BACK TO ULUNDI PLAZA TAXI RANK USING THE SAME ROUTE.

12.19

KZPRERC2797912 - ULUNDI TO ISITETEMUN IDLEBE (LOCAL)
FROM ULUNDI-TAXI RANK AND TURN RIGHT TO JOIN PRINCESS MAGOGO STREET AND TURN RIGHT TO JOIN KING DINIZULU HIGHWAY AND TURN
LEFT TO JOIN P244 AND PROCEED PASS NKONJENI AREA, AND PROCEED TO MHLAHLANE RESERVE AND TURN RIGHT TO JOIN P704 PROCEED TO
KWAMAHLEZA RESERVE AND TURN RIGHT TO JOIN 2292, PROCEED TO GOQO RESERVE, PROCEED TO KWANGENETSHENI RESERVE AND TURN BACK
TO JOIN P704, PROCEED AND PASS IDLEBE STORE AND TURN RIGHT TO D1718, PASS IDLEBE SCHOOL AND TURN RIGHT WITH 2293 PROCEED TO
OGODWENI RESERVE PROCEED TO D1718 AND TURN RIGHT WITH P704 PASS MWELASE PRIMARY SCHOOL PROCEED TO MLOVU RESERVE AND
TURN BACK WITH P704 AND TURN RIGHT WITH D1719 TO ISITETEMU RESERVE LOADING AND OFF LOADING ALONG THE ROAD AND TURN BACK TO
ULUNDI -PLAZA TAXI RANK USING THE SAME ROUTE.

12.20 KZPRERC2797961 - ULUNDI TO OSUTHU (LOCAL)

TO FROM ULUNDI PLAZA TAXI RANK TURN RIGHT TO JOIN PRINCESS MAGOGO STREET AND TURN RIGHT TO JOIN KING DINIZULU HIGHWAY PROCEED TO P522 PASS NDINDE RESERVE PROCEED PASS KWAMAME TURN LEFT WITH D1820 TO OSUTU RESERVE LOADING AND OFF LOADING ALONG THE ROAD PROCEED PASS SONKESHANA PRIMARY SCHOOL LOADING AND OFF LOADING ALONG THE ROAD ,PROCEED AND PASS OSUTHU SCHOOL LOADING AND OFF LOADING ALONG THE ROAD PROCEED AND PASS QUEEN KAMSWELI SCHOOL LOADING AND OFF LOADING ALONG THE ROAD AND PROCEED TO OSUTHU TAXI RANK LOADING AND OFF LOADING ALONG THE ROAD AND TURN BACK TO ULUNDI PLAZA TAXI RANK USING THE SAME ROUTE

12.21

KZPRERC2798010 - ULUNDI TO ESIGODIPHOLA (LOCAL)
FROM ULUNDI PLAZA TAXI RANK AND TURN RIGHT TO JOIN PRINCESS MAGOGO STREET AND TURN LEFT TO JOIN KING DINIZULU HIGHWAY AND
TURN RIGHT TO JOIN R34 LOADING AND OFF LOADING ALONG THE ROAD PROCEED AND PASS MAKHOSINI RESERVE AND TURN RIGHT TO
LANDULWAZI PRIMARY SCHOOL AND PROCEED TO ESIGODIPHOLA RESERVE LOADING AND OFF LOADING ALONG THE ROAD, PROCEED AND PASS
LANDULWAZI PRIMARY SCHOOL LOADING AND OFF LOADING ALONG THE ROAD AND TURN BACK TO ULUNDI PLAZA TAXI RANK USING THE SAME ROUTE DETAILED

KZPRERC2798059 - ULUNDI TO DENNY DALTON (LOCAL) FROM ULUNDI PLAZA TAXI RANK AND TURN RIGHT TO JOIN PRINCESS MAGOGO STREET AND TURN LEFT TO JOIN KING DINIZULU HIGHWAY PROCEED TO ULUNDI 19 WITH P52 AND TURN HIGHT TO JOIN PHINCESS MAGGIGS STREET AND TURN LEFT TO JOIN KING DINIZULU HIGHWAY
PROCEED TO ULUNDI 19 WITH P52 AND TURN RIGHT TO JOIN R34, PROCEED TO EMAKHOSINI RESERVE LOADING AND OFF LOADING ALLONG THE
PROCEED AND CROSS MAPHOMA BRIDGE PASS MPOFAZANA CRÈCHE PROCEED TO P47 AND TURN RIGHT TO DENNY DALTON PASS MDUMEZWENI
STORE LOADING AND OFF LOADING ALONG THE ROAD PROCEED AND TURN RIGHT WITH PASS BUHLEBELANGA SCHOOL LOADING AND OFF
LOADING ALONG THE ROAD AND TURN LEFT PASS MPUNGAMHLOPHE POLICE STATION LOADING AND OFF LOADING ALONG THE ROAD PASS
PENTECOSTAL CHURCH LOADING AND OFF LOADING ALONG THE ROAD PROCEED WITH D 3142 LOADING AND OFF LOADING ALONG THE ROAD AND TURN LEFT WITH D 3144 PROCEED TO EZIBOMVU RESERVE AND TURN BACK TO ULUNDI-PLAZA TAXI RANK USING THE SAME ROUTE

12.23

KZPRERC2798108 - ULUNDI TO BABANANGO (LOCAL DISTANCE)
FROM ULUNDI – PLAZA TAXI RANK AND TURN RIGHT TO JOIN PRINCESS MAGOGO STREET AND TURN LEFT TO JOIN KING DINIZULU HIGHWAY, AND
PROCEED TO ULUNDI 19 WITH R 66 TO JOIN R34 PASS EMAKHOSINI RESERVE AND TURN LEFT TO BABANANGO RESERVE WITH P432 LOADING AND
OFF LOADING ALONG THE ROAD PROCEED WITH P432 TO BABANAGO PASS KONINGSDAL FARM PROCEED AND CROSS MPEMBENI BRIDGE
PROCEED TO P250,LOADING AND OFF LOADING ALONG THE ROAD TURN RIGHT TO JOIN P48 PROCEED TO BABANANGO LOADING AND OFF LOADING ALONG THE ROAD, PASS BABANANGO VILLAGE PROCEED TO BABANANGO TAXI RANK AND TURN BACK TO ULUNDI -PLAZA TAXI RANK USING THE

KZPRERC2798157 - ULUNDI VIA KWACEZA TO VRYHEID (LONG DISTANCE) 12.24

FROM ULUNDI-PLAZA TAXI RANK TURN RIGHT TO JOIN PRINCESS MAGOGO STREET AND TURN RIGHT TO JOIN KING DINIZULU HIGHWAY PROCEED TO JOIN P522, PROCEED TO MADAKA RESERVE LOADING AND OFF LOADING ALONG THE ROAD, PROCEED TO NDINDE RESERVE LOADING AND OFF LOADING ALONG THE ROAD, PROCEED TO MAME RESERVE, LOADING AND OFF LOADING ALONG THE ROAD PROCEED WITH P522\ R66 AND TURN LOADING ALONG THE HOAD, PROCEED TO MAME RESERVE, LOADING AND OFF LOADING ALONG THE HOAD PROCEED WITH PS22/466 AND TURN LEFT TO KWA-CEZA PROCEED TO PHANGODE RESERVE, LOADING AND OFF LOADING ALONG THE ROAD, PROCEED TO EZIMFABENI RESERVE, LOADING AND OFF LOADING ALONG THE ROAD, PROCEED TO DAMBA RESERVE LOADING ALONG THE ROAD, PROCEED TO DAMBA RESERVE LOADING AND OFF LOADING ALONG THE ROAD, PROCEED TO NHLONGA RESERVE LOADING AND OFF LOADING ALONG THE ROAD, PROCEED TO KWA-BRUSH RESERVE LOADING AND OFF LOADING AND TURN BACK TO KWADUVELA USING THE SAME ROUTE.

12.25



12.26	KZPRERC2798304 - ULUNDI TO DUNDEE (LONG DISTANCE) FROM ULUNDI TAXI RANK TURN RIGHT TO JOIN PRINCESS MAGOGO AND TURN LEFT TO JOIN KING DINIZULU HIGHWAY JOIN R66, PROCEED TO ULUNDII9 AND TURN RIGHT TO JOIN R34 PROCEED AND TURN LEFT TO JOIN R33, TURN LEFT AND PROCEED WITH R33 TO DUNDEE AND TURN RIGHT TAXI RANK. OFFLOAD AND LOAD PASSENGERS BACK TO ULUNDI USING THE SAME ROUTE.
12.27	KZPRERC2798353 - ULUNDI TO NEWCASTLE (LONG DISTANCE) FROM ULUNDI PLAZA TAXI RANK TURN RIGHT TO JOIN PRINCESS MAGOGO TURN LEFT TO JOIN KING DINUZULU HIGHWAY JOIN R66 TURN RIGHT TO JOIN R34 PROCEED AND TURN LEFT TO JOIN R 33 AND TURN LEFT PROCEED AND TURN RIGHT AT BLOOD RIVER INTERSECTION, PROCEED TURN LEFT TO JOIN P483 TURN LEFT TO JOIN N11 TURN RIGHT TO JOIN ALLEN STREET JOIN MURCHISON STREET AND TURN TO NEWCASTLE TAXI RANK USING VOORTREKKER STREET DROP PASSENGERS, PICK UP PASSENGERS AND RETURN TO ULUNDI USING THE SAME ROUTE.
12.28	KZPRERC2798402 - ULUNDI TO LADYSMITH (LONG DISTANCE) FROM ULUNDI TAXI RANK TURN RIGHT TO JOIN PRINCESS MAGOGO STREET, TURN LEFT TO JOIN KING DINUZULU HIGHWAY, PROCEED TO ULUNDI 19 TURN RIGHT TO JOIN R34, PROCEED TO R33, PROCEED TO DUNDEE PROCEED TO R602, PROCEED TO N11 BECOMING NEWCASTLE ROAD, PROCEED TO LADYSMITH TAXI RANK ON QUEEN STREET OFF LOADING AND LOADING AND BACK TO ULUNDI USING THE SAME ROUTE.
12.29	KZPRERC2798206 - ULUNDI VIA KWADUVELA TO JOHANNESBURG (LONG DISTANCE) FROM ULUNDI TAXI RANK TURN RIGHT TO JOIN PRINCESS MAGGGO STREET AND TURN RIGHT TO JOIN KING DINIZULU HIGHWAY AND TURN LEFT TO JOIN P522 PROCEED TO MADAKA RESERVE, PROCEED TO MAME RESERVE, PROCEED WITH P522'R66 AND TURN LEFT TO P487 TO KWACEZA PROCEED TO PHANGODE RESERVE, PROCEED TO EZIMFABENI RESERVE, PROCEED TO DLABANE RESERVE PROCEED, TO DAMBA RESERVE PROCEED TO NHLONGA RESERVE, PROCEED TO KWABRUSH RESERVE, TURN WITH D1722 TO RESERVE, PROCEED TO KWADUVELA RESERVE PROCEED TO THULASIZWEYCEZA HOSPITAL, PROCEED TO MHONGOZINI SCHOOL PROCEED TO KWADUVELA LOADING PROCEED TO P487, TURN RIGHT TO JOIN R34, AND TURN RIGHT TOWARDS VRYHEID, AND TURN LEFT TO JOIN R33 TURN RIGHT PROCEED TO JOIN N11 PROCEED TO VOLKRUST PROCEED TO R23, PROCEED TO N3, PROCEED TO M2 PROCEED TO JOIN RISSIK STREET PROCEED TO PARK CITY RANK, LOADING AND OFF LOADING ALONG THE ROAD AND TURN BACK TO ULUNDI USING THE SAME ROUTE.



LGKZNG33-2022-NOV

1)	Application Number: APP0143019	2)	Gazette Number: LGKZNG33-2022-NOV
3)	Applicant: MS NDWANDWE ID NO. 7505065628084 Association: MAHLABATHINI-ULUNDI TRANS. ASSOCIATION	4)	Applicant Address: P.O BOX 284 CEZA 3866
5)	Existing Licence Holder: NOT APPLICABLE ID NO. NOT APPLICABLE	6)	Existing Licence Holder Address: NOT APPLICABLE
7)	Type of application: ADD AUTHORISATIONS/ROUTES	8)	Operating Licence Number: LGKZN0803001504
9)	Vehicle Type: MINIBUS	10)	1 X 15 (SEATED) + 0 (STANDING)
11)	Region: ZULULAND		
12.1	KZPRERC2797030 - ULUNDI TO MABEDLANA (LOCAL) FROM ULUNDI PLAZA TAXI RANK TURN RIGHT TO JOIN PRINCESS MAGOGO GUMEDE STREET WHICH BECOMES UMKHULUTSHANE STREET AND TURN LOADING AND OFFLOADING ALONG THE ROAD, TURN RIGHT ON THE RESER OFFLOADING ALONG THE ROAD AND TURN BACK TO ULUNDI PLAZA TAXI RA	TO JOIN RVOIR T <i>I</i>	P734 ROAD TO NDLOVANE HIGH SCHOOL ROAD.GO STRAIGHT, ANKS TOWARDS MHLAHLANE RESERVE LOADING AND
12.2	KZPRERC2797079 - ULUNDI TO MKHAZANA (LOCAL) FROM ULUNDI PLAZA TAXI RANK TURN RIGHT TO JOIN PRINCESS MAGOGO LOADING ALONG THE ROAD STRAIGHT AND PASS MAQHINGA HIGH SCHOOI BACK TOWARDS WHITE UMFOLOZI BRIDGE TOWARDS KWAMJIBHA RESERV ROUTE.	L TURN F	RIGHT TOWARDS GODLUMKHONTO PRIMARY SCHOOL AND TURN
12.3	KZPRERC2797128 - ULUNDI TO UNIT A (LOCAL) FROM ULUNDI PLAZA TAXI RANK TURN RIGHT TO JOIN PRINCESS MAGOGO MNYAMANA ROAD TURN LEFT TO JOIN MFOLOZI STREET AND TURN BACK T		
12.4	KZPRERC2797177 - ULUNDI TO UNIT C & D (LOCAL) FROM ULUNDI PLAZA TAXI RANK TURN RIGHT TO JOIN PRINCESS MAGOGO PASS UNIT C LOADING AND OFF LOADING ALONG THE ROAD PASS, PRINCE SECTION D AND TURN LEFT TO JOIN DR. DENNIS MADIDE STREET PROCEEI THE ROAD TURN RIGHT TO JON F.T MDLALOSE STREET LOADING AND OFF USING THE SAME ROUTE.	DABULA DING TO	AMANZI SCHOOL TURN RIGHT TO JOIN KING SHAKA STREET TO EMTHONJANENI STREET LOADING AND OFF LOADING ALONG
12.5	KZPRERC2797226 - ULUNDI TO MASHONA (LOCAL) FROM ULUNDI PLAZA TAXI RANK TURN RIGHT TO JOIN PRINCESS MAGOGO LOADING ALONG THE ROAD, PASS MAHLABATHINI PRIMARY SCHOOL TURN PROCEED TO ST. FRANCIS HOSPITAL AND TURN BACK TO ULUNDI PLAZA TA	RIGHT 1	TO JOIN P702 LOADING AND OFF LOADING ALONG THE ROAD
12.6	KZPRERC2797275 - ULUNDI TO NKONJENI (LOCAL) FROM ULUNDI PLAZA TAXI RANK TURN RIGHT TO JOIN PRINCESS MAGOGO JOIN P244MAYIWANE-MASHONA JUNCTION TURN RIGHT WITH D1721 TO NK PROCEED TO KWAPHINDANGENE RESERVE LOADING AND OFF LOADING AL LOADING ALONG THE ROAD, PROCEED WITH D1717 TO VEZUNYAWO AND RANK USING THE SAME ROUTE.	ONJENI ONG TH	HOSPITAL LOADING AND OFF LOADING ALONG THE ROAD IE ROAD, PROCEED TO KWANGILAZI STORE LOADING AND OFF
12.7	KZPRERC2797324 - ULUNDI TO NHLAZATSHE (LOCAL) FROM ULUNDI PLAZA TAXI RANK TURN RIGHT TO JOIN PRINCESS MAGOGO LEFT WITH P244 PROCEED TO MHLAHLANE RESERVE LOADING AND OFF LO NHLAZATSHE RESERVE LOADING AND OFF LOADING ALONG THE ROAD ANI	DADING A	ALONG THE ROAD, PASS THWASANE HIGH SCHOOL PROCEED TO
12.8	KZPRERC2797373 - ULUNDI TO XOLO \ LOMO (LOCAL) FROM ULUNDI PLAZA TAXI RANK TURN RIGHT TO JOIN PRINCESS MAGOGO RIGHT TO JOIN P702 PROCEED AND PASS MASHONA, PASS ST FRANSIS, PA ROAD AND PROCEED TO XOLO LOADING AND OFF LOADING ALONG THE RI ALONG THE ROAD AND TURN LEFT TO XASANA RESERVE LOADING AND OF LOMO RESERVE LOADING AND OFF LOADING ALONG THE ROAD, PROCEED PROCEED WITH P702 AND PASS LOMO CLINIC LOADING AND OFF LOADING WITHP702 LOADING AND OFF LOADING ALONG THE ROAD AND TURN BACK	SS KWA DAD PR F LOADI TO ISIPI ALONG	VUTHELA RESERVE, LOADING AND OFF LOADING ALONG THE OCEED TO ISPHIVA RESERVELLOMO LOADING AND OFF LOADING NG ALONG THE ROAD.AND TURN BACK TO P702 PROCEED TO HIVA RESERVE LOADING AND OFF LOADING ALONG THE ROAD THE ROAD AND PASS MTHUNZIWOXOLO SCHOOL PROCEED
12.9	KZPRERC2797422 - ULUNDI TO NTANDAKUWELA (LOCAL). FROM ULUNDI PLAZA TAXI RANK TURN RIGHT TO JOIN PRINCESS MAGOGO RIGHT TO JOIN P702 AND PROCEED TO NTANDAKUWELA RESERVE LOADIN RESERVE LOADING AND OFF LOADING ALONG THE ROAD, PROCEED TO SA ALONG THE ROAD AND TURN BACK TO ULUNDI –PLAZA TAXI RANK USING T	g and c Ngoyan	OFF LOADING ALONG THE ROAD, PROCEED TO MANEKWANE NE RESERVE LOADING AND OFF LOADING AND OFF LOADING
12.10	KZPRERC2797471 - ULUNDI TO WELA (LOCAL) FROM ULUNDI-PLAZA TAXI RANK TURN RIGHT TO JOIN PRINCESS MAGOOG WITH P702 AND TURN RIGHT TO WELLA RESERVE LOADING AND OFF LOADIN WITH SAME ROUTE TO ULUNDI-PLAZA TAXI RANK.		
12.11	KZPRERC2797520 - ULUNDI TO ZONDELA (LOCAL) FROM ULUNDI – PLAZA TAXI RANK TURN LEFT TO JOIN PRINCESS MAGOGO JOIN KING MPANDE STREET, PASS KING MAGEBA PUBLIC SCHOOL AND BAC		
12.12	KZPRERC2797569 - ULUNDI TO THOKOZA (LOCAL) FROM ULUNDI – PLAZA TAXI RANK TURN RIGHT TO JOIN PRINCESS MAGOG KING CETSHWAYO HIGHWAYP700 TURN RIGHT TOWARDS THENGISANGAY LOADING ALONG THE ROAD PROCEED TO THOKOZA RESERVE AND RETURI	E PRIMA	RY SCHOOL AND PASS THOKOZA STORE LOADING AND OFF
12.13	KZPRERC2797618 - ULUNDI TO EZIHLABENI (LOCAL) FROM ULUNDI-PLAZA TAXI RANK TURN RIGHT TO JOIN PRINCESS MAGOGO JOIN KING CETSHWAYO\P700 PASS ONDINI MUSEUM TURN LEFT TO NDAYIN ULUNDI PLAZA TAXI RANK WITH SAME ROUTE.		



LGKZNG33-2022-NOV

REGION: ALL

KZPRERC2797667 - ULUNDI TO NHLUNGWANE (LOCAL)
FROM ULUNDI - PLAZA TAXI RANK TURN RIGHT TO JOIN PRINCESS MAGOGO AND TURN LEFT TO JOIN KING CETSHWAYO HIGHWAY \P700 PASS
NQUNQE PRIMARY SCHOOL, PASS MLABA TRIBAL AUTHORITY SCHOOL, TURN LEFT TO NTILINGWE RESERVE LOADING AND OFF LOADING ALONG
THE ROAD AND TURN BACK TO P700 TURN LEFT TO KWATHUTHU, PROCEED TO NKONJANE LOADING AND OFF LOADING ALONG THE ROAD, AND
TURN BACK TO P700, TURN LEFT TO NTABANKULU RESERVE LOADING AND OFF LOADING ALONG THE ROAD. TURN BACK TO P700 PROCEED TO
DINDI RESERVE WITH P700 LOADING AND OFF LOADING ALONG THE ROAD ,TURN RIGHT WITH D1702 TO NJOMELWANE RESERVE LOADING AND OFF
LOADING ALONG THE ROAD AND TURN BACK TO P700 PROCEED AND PASS NHLUNGWANE HIGH SCHOOL TURN LEFT TO ZILULWANE RESERVE
LOADING ALONG THE ROAD AND BACK TO P700 PROCEED AND TURN RIGHT WITH D1733 TO NOULWANE RESERVE LOADING AND OFF
LOADING ALONG THE ROAD AND BACK TO P700 PROCEED AND TURN LEFT WITH HLUSHWANA PRIMARY SCHOOL TO BHEKIMBAZO RESERVE AND
BACK TO ULUNDI-PLAZA TAXI RANK USING THE SAME ROUTE. 12.14

12.15 KZPRERC2797716 - ULUNDI TO OKHUKHO (LOCAL)

BACK TO ULUNDI-PLAZA TAXI RANK USING THE SAME ROUTE

FROM ULUNDI PLAZA TAXI RANK TURN RIGHT TO JOIN PRINCESS MAGOGO STREET, AND TURN LEFT TO JOIN KING DINIZULU HIGHWAY AND TURN LEFT TO KING CETSHWAYO\P700 PASS MGABABA RESERVE LOADING AND OFF LOADING ALONG THE ROAD PROCEED TO OKHUKHO MINE AND TURN BACK TO ULUNDI PLAZA TAXI RANK USING THE SAME ROUTE.

12.16

KZPRERC2797765 - ULUNDI TO DUMANENI (LOCAL) FROM ULUNDI PLAZA TAXI RANK TURN RIGHT TO JOIN PRINCESS MAGOGO STREET AND TURN LEFT TO KING CETSHWAYO\P700 AND TURN RIGHT TO DUMANENI RESERVE LOADING AND OFF LOADING ALONG THE ROAD PASS TSHENILOLWAZI SCHOOL PROCEED TO DUMANENI AND PASS KWAMAYISE STORE AND PROCEED TO EKUJULENI SCHOOL AND TURN BACK TO ULUNDI-PLAZA TAXI RANK USING THE SAME ROUTE

KZPRERC2797814 - ULUNDI TO HLOPHEKHULU (LOCAL) 12.17

FROM ULUNDI-PLAZA TAXI RANK TURN RIGHT TO PRINCESS MAGOGO STREET AND TURN LEFT TO KING DINIZULU HIGHWAY AND TURN LEFT TO KING CETSHWAYO AND TURN LEFT WITH D1700 PROCEED TO HLOPHEKHULU TURN RIGHT TO D1715 PASS KWAGIJIMA STORE AND TURN BACK AND TURN BACK AND TURN BACK AT HLOPHEKHULU RESERVE AND TURN BACK TO ULUNDI-PLAZA TAXI RANK USING THE SAME ROUTE.

12.18

KZPRERC2797863 - ULUNDI TO KWACEZA (LOCAL)
FROM ULUNDI PLAZA TAXI RANK ASSOCIATION TURN RIGHT TO JOIN PRINCESS MAGOGO STREET AND TURN RIGHT TO JOIN KING DINUZULU
HIGHWAY PROCEED TO JOIN P522,PROCEED TO MADAKA RESERVE LOADING AND OFF LOADING ALONG THE ROAD, PROCEED TO NDINDE RESERVE
LOADING AND OFF LOADING ALONG THE ROAD, PROCEED TO MAME RESERVE, LOADING AND OFF LOADING ALONG THE ROAD PROCEED WITH
P52/R66 AND TURN LEFT WITH P487 TO KWACEZA PROCEED TO PHANGODE RESERVE LOADING AND OFF LOADIND ALONG THE ROAD, PROCEED
TO EZIMFABENI RESERVE LOADING AND OFF LOADING ALONG THE ROAD, PROCEED ROAD, PROCEED TO DAMBA RESERVE LOADING AND OFF LOADING ALONG THE ROAD, PROCEED TO MILONGA RESERVE LOADING AND OFF LOADING AND HOSPITAL AND TURN BACK TO CEZA HOSPITAL, PROCEED TO MPHONGOZINI SCHOOL LOADING AND OFF LOADING ALONG THE ROAD AND BACK TO ULUNDI PLAZA TAXI RANK USING THE SAME ROUTE.

12.19

KZPRERC2797912 - ULUNDI TO ISITETEMUN IDLEBE (LOCAL)
FROM ULUNDI-TAXI RANK AND TURN RIGHT TO JOIN PRINCESS MAGOGO STREET AND TURN RIGHT TO JOIN KING DINIZULU HIGHWAY AND TURN
LEFT TO JOIN P244 AND PROCEED PASS NKONJENI AREA, AND PROCEED TO MHLAHLANE RESERVE AND TURN RIGHT TO JOIN P704 PROCEED TO
KWAMAHLEZA RESERVE AND TURN RIGHT TO JOIN 2292, PROCEED TO GOQO RESERVE, PROCEED TO KWANGENETSHENI RESERVE AND TURN BACK
TO JOIN P704, PROCEED AND PASS IDLEBE STORE AND TURN RIGHT TO D1718, PASS IDLEBE SCHOOL AND TURN RIGHT WITH 2293 PROCEED TO
OGODWENI RESERVE PROCEED TO D1718 AND TURN RIGHT WITH P704 PASS MWELASE PRIMARY SCHOOL PROCEED TO MLOVU RESERVE AND
TURN BACK WITH P704 AND TURN RIGHT WITH D1719 TO ISITETEMU RESERVE LOADING AND OFF LOADING ALONG THE ROAD AND TURN BACK TO
ULUNDI -PLAZA TAXI RANK USING THE SAME ROUTE.

12.20 KZPRERC2797961 - ULUNDI TO OSUTHU (LOCAL)

TO FROM ULUNDI PLAZA TAXI RANK TURN RIGHT TO JOIN PRINCESS MAGOGO STREET AND TURN RIGHT TO JOIN KING DINIZULU HIGHWAY PROCEED TO P522 PASS NDINDE RESERVE PROCEED PASS KWAMAME TURN LEFT WITH D1820 TO OSUTU RESERVE LOADING AND OFF LOADING ALONG THE ROAD PROCEED PASS SONKESHANA PRIMARY SCHOOL LOADING AND OFF LOADING ALONG THE ROAD ,PROCEED AND PASS OSUTHU SCHOOL LOADING AND OFF LOADING ALONG THE ROAD PROCEED AND PASS QUEEN KAMSWELI SCHOOL LOADING AND OFF LOADING ALONG THE ROAD AND PROCEED TO OSUTHU TAXI RANK LOADING AND OFF LOADING ALONG THE ROAD AND TURN BACK TO ULUNDI PLAZA TAXI RANK USING THE SAME ROUTE

12.21

KZPRERC2798010 - ULUNDI TO ESIGODIPHOLA (LOCAL)
FROM ULUNDI PLAZA TAXI RANK AND TURN RIGHT TO JOIN PRINCESS MAGOGO STREET AND TURN LEFT TO JOIN KING DINIZULU HIGHWAY AND
TURN RIGHT TO JOIN R34 LOADING AND OFF LOADING ALONG THE ROAD PROCEED AND PASS MAKHOSINI RESERVE AND TURN RIGHT TO
LANDULWAZI PRIMARY SCHOOL AND PROCEED TO ESIGODIPHOLA RESERVE LOADING AND OFF LOADING ALONG THE ROAD, PROCEED AND PASS
LANDULWAZI PRIMARY SCHOOL LOADING AND OFF LOADING ALONG THE ROAD AND TURN BACK TO ULUNDI PLAZA TAXI RANK USING THE SAME ROUTE DETAILED

KZPRERC2798059 - ULUNDI TO DENNY DALTON (LOCAL) FROM ULUNDI PLAZA TAXI RANK AND TURN RIGHT TO JOIN PRINCESS MAGOGO STREET AND TURN LEFT TO JOIN KING DINIZULU HIGHWAY PROCEED TO ULUNDI 19 WITH P52 AND TURN HIGHT TO JOIN PHINCESS MAGGIGS STREET AND TURN LEFT TO JOIN KING DINIZULU HIGHWAY
PROCEED TO ULUNDI 19 WITH P52 AND TURN RIGHT TO JOIN R34, PROCEED TO EMAKHOSINI RESERVE LOADING AND OFF LOADING ALLONG THE
PROCEED AND CROSS MAPHOMA BRIDGE PASS MPOFAZANA CRÈCHE PROCEED TO P47 AND TURN RIGHT TO DENNY DALTON PASS MDUMEZWENI
STORE LOADING AND OFF LOADING ALONG THE ROAD PROCEED AND TURN RIGHT WITH PASS BUHLEBELANGA SCHOOL LOADING AND OFF
LOADING ALONG THE ROAD AND TURN LEFT PASS MPUNGAMHLOPHE POLICE STATION LOADING AND OFF LOADING ALONG THE ROAD PASS
PENTECOSTAL CHURCH LOADING AND OFF LOADING ALONG THE ROAD PROCEED WITH D 3142 LOADING AND OFF LOADING ALONG THE ROAD AND TURN LEFT WITH D 3144 PROCEED TO EZIBOMVU RESERVE AND TURN BACK TO ULUNDI-PLAZA TAXI RANK USING THE SAME ROUTE

12.23

KZPRERC2798108 - ULUNDI TO BABANANGO (LOCAL DISTANCE)
FROM ULUNDI – PLAZA TAXI RANK AND TURN RIGHT TO JOIN PRINCESS MAGOGO STREET AND TURN LEFT TO JOIN KING DINIZULU HIGHWAY, AND
PROCEED TO ULUNDI 19 WITH R 66 TO JOIN R34 PASS EMAKHOSINI RESERVE AND TURN LEFT TO BABANANGO RESERVE WITH P432 LOADING AND
OFF LOADING ALONG THE ROAD PROCEED WITH P432 TO BABANAGO PASS KONINGSDAL FARM PROCEED AND CROSS MPEMBENI BRIDGE
PROCEED TO P250,LOADING AND OFF LOADING ALONG THE ROAD TURN RIGHT TO JOIN P48 PROCEED TO BABANANGO LOADING AND OFF LOADING ALONG THE ROAD, PASS BABANANGO VILLAGE PROCEED TO BABANANGO TAXI RANK AND TURN BACK TO ULUNDI -PLAZA TAXI RANK USING THE

KZPRERC2798157 - ULUNDI VIA KWACEZA TO VRYHEID (LONG DISTANCE) 12.24

FROM ULUNDI-PLAZA TAXI RANK TURN RIGHT TO JOIN PRINCESS MAGOGO STREET AND TURN RIGHT TO JOIN KING DINIZULU HIGHWAY PROCEED TO JOIN P522, PROCEED TO MADAKA RESERVE LOADING AND OFF LOADING ALONG THE ROAD, PROCEED TO NDINDE RESERVE LOADING AND OFF LOADING ALONG THE ROAD, PROCEED TO MAME RESERVE, LOADING AND OFF LOADING ALONG THE ROAD PROCEED WITH P522\ R66 AND TURN LOADING ALONG THE HOAD, PROCEED TO MAME RESERVE, LOADING AND OFF LOADING ALONG THE HOAD PROCEED WITH PS221 466 AND TURN LEFT TO KWA-CEZA PROCEED TO PHANGODE RESERVE, LOADING AND OFF LOADING ALONG THE ROAD, PROCEED TO EZIMFABENI RESERVE, LOADING AND OFF LOADING ALONG THE ROAD, PROCEED TO DAMBA RESERVE LOADING ALONG THE ROAD, PROCEED TO DAMBA RESERVE LOADING AND OFF LOADING ALONG THE ROAD, PROCEED TO NHLONGA RESERVE LOADING AND OFF LOADING ALONG THE ROAD, PROCEED TO KWA-BRUSH RESERVE LOADING AND OFF LOADING AND TURN BACK TO KWADUVELA USING THE SAME ROUTE.

12.25



12.26	KZPRERC2798304 - ULUNDI TO DUNDEE (LONG DISTANCE) FROM ULUNDI TAXI RANK TURN RIGHT TO JOIN PRINCESS MAGOGO AND TURN LEFT TO JOIN KING DINIZULU HIGHWAY JOIN R66, PROCEED TO ULUNDII9 AND TURN RIGHT TO JOIN R34 PROCEED AND TURN LEFT TO JOIN R33, TURN LEFT AND PROCEED WITH R33 TO DUNDEE AND TURN RIGHT TAXI RANK. OFFLOAD AND LOAD PASSENGERS BACK TO ULUNDI USING THE SAME ROUTE.
12.27	KZPRERC2798353 - ULUNDI TO NEWCASTLE (LONG DISTANCE) FROM ULUNDI PLAZA TAXI RANK TURN RIGHT TO JOIN PRINCESS MAGOGO TURN LEFT TO JOIN KING DINUZULU HIGHWAY JOIN R66 TURN RIGHT TO JOIN R34 PROCEED AND TURN LEFT TO JOIN R 33 AND TURN LEFT PROCEED AND TURN RIGHT AT BLOOD RIVER INTERSECTION, PROCEED TURN LEFT TO JOIN P483 TURN LEFT TO JOIN N11 TURN RIGHT TO JOIN ALLEN STREET JOIN MURCHISON STREET AND TURN TO NEWCASTLE TAXI RANK USING VOORTREKKER STREET DROP PASSENGERS, PICK UP PASSENGERS AND RETURN TO ULUNDI USING THE SAME ROUTE.
12.28	KZPRERC2798402 - ULUNDI TO LADYSMITH (LONG DISTANCE) FROM ULUNDI TAXI RANK TURN RIGHT TO JOIN PRINCESS MAGOGO STREET, TURN LEFT TO JOIN KING DINUZULU HIGHWAY, PROCEED TO ULUNDI 19 TURN RIGHT TO JOIN R34, PROCEED TO R33, PROCEED TO DUNDEE PROCEED TO R602, PROCEED TO N11 BECOMING NEWCASTLE ROAD, PROCEED TO LADYSMITH TAXI RANK ON QUEEN STREET OFF LOADING AND LOADING AND BACK TO ULUNDI USING THE SAME ROUTE.
12.29	KZPRERC2798206 - ULUNDI VIA KWADUVELA TO JOHANNESBURG (LONG DISTANCE) FROM ULUNDI TAXI RANK TURN RIGHT TO JOIN PRINCESS MAGGGO STREET AND TURN RIGHT TO JOIN KING DINIZULU HIGHWAY AND TURN LEFT TO JOIN P522 PROCEED TO MADAKA RESERVE, PROCEED TO MAME RESERVE, PROCEED WITH P522'R66 AND TURN LEFT TO P487 TO KWACEZA PROCEED TO PHANGODE RESERVE, PROCEED TO EZIMFABENI RESERVE, PROCEED TO DLABANE RESERVE PROCEED, TO DAMBA RESERVE PROCEED TO NHLONGA RESERVE, PROCEED TO KWABRUSH RESERVE, TURN WITH D1722 TO RESERVE, PROCEED TO KWADUVELA RESERVE PROCEED TO THULASIZWEYCEZA HOSPITAL, PROCEED TO MHONGOZINI SCHOOL PROCEED TO KWADUVELA LOADING PROCEED TO P487, TURN RIGHT TO JOIN R34, AND TURN RIGHT TOWARDS VRYHEID, AND TURN LEFT TO JOIN R33 TURN RIGHT PROCEED TO JOIN N11 PROCEED TO VOLKRUST PROCEED TO R23, PROCEED TO N3, PROCEED TO M2 PROCEED TO JOIN RISSIK STREET PROCEED TO PARK CITY RANK, LOADING AND OFF LOADING ALONG THE ROAD AND TURN BACK TO ULUNDI USING THE SAME ROUTE.



LGKZNG33-2022-NOV

1)	Application Number: APP0143020	2)	Gazette Number: LGKZNG33-2022-NOV
3)	Applicant: M MTHETHWA ID NO. 8405090993083 Association: MAHLABATHINI-ULUNDI TRANS. ASSOCIATION	4)	Applicant Address: P O BOX 151 CEZA
5)	Existing Licence Holder: NOT APPLICABLE ID NO. NOT APPLICABLE	6)	3866 Existing Licence Holder Address: NOT APPLICABLE
7)	Type of application: ADD AUTHORISATIONS/ROUTES	8)	Operating Licence Number: LGKZN0803001356
9)	Vehicle Type: MINIBUS	10)	1 X 15 (SEATED) + 0 (STANDING)
11)	Region: ZULULAND		
12.1	KZPRERC2797030 - ULUNDI TO MABEDLANA (LOCAL) FROM ULUNDI PLAZA TAXI RANK TURN RIGHT TO JOIN PRINCESS MAGOGO CROSS KING DINIZULU GO STRAIGHT AND TURN LEFT WITH INKOSI GUMEDE STREET WHICH BECOMES UMKHULUTSHANE STREET AND TURN TO JOIN P734 ROAD TO NDLOVANE HIGH SCHOOL ROAD.GO STRAIGHT, LOADING AND OFFLOADING ALONG THE ROAD, TURN RIGHT ON THE RESERVOIR TANKS TOWARDS MHLAHLANE RESERVE LOADING AND OFFLOADING ALONG THE ROAD AND TURN BACK TO ULUNDI PLAZA TAXI RANK USING THE SAME ROUTE.		
12.2	KZPRERC2797079 - ULUNDI TO MKHAZANA (LOCAL) FROM ULUNDI PLAZA TAXI RANK TURN RIGHT TO JOIN PRINCESS MAGOGO CROSS KING DINIZULU STRAIGHT TO MKHAZANE LOADING AND OFF- LOADING ALONG THE ROAD STRAIGHT AND PASS MAQHINGA HIGH SCHOOL TURN RIGHT TOWARDS GODLUMKHONTO PRIMARY SCHOOL AND TURN BACK TOWARDS WHITE UMFOLOZI BRIDGE TOWARDS KWAMJIBHA RESERVE AND TURN BACK TO ULUNDI PLAZA TAXI RANK USING THE SAME ROUTE.		
12.3	KZPRERC2797128 - ULUNDI TO UNIT A (LOCAL) FROM ULUNDI PLAZA TAXI RANK TURN RIGHT TO JOIN PRINCESS MAGOGO MNYAMANA ROAD TURN LEFT TO JOIN MFOLOZI STREET AND TURN BACK		
12.4	KZPRERC2797177 - ULUNDI TO UNIT C & D (LOCAL) FROM ULUNDI PLAZA TAXI RANK TURN RIGHT TO JOIN PRINCESS MAGOGO PASS UNIT C LOADING AND OFF LOADING ALONG THE ROAD PASS, PRINCE SECTION D AND TURN LEFT TO JOIN DR. DENNIS MADIDE STREET PROCEE THE ROAD TURN RIGHT TO JON F.T MDLALOSE STREET LOADING AND OFF USING THE SAME ROUTE.	DABULA	AMANZI SCHOOL TURN RIGHT TO JOIN KING SHAKA STREET TO EMTHONJANENI STREET LOADING AND OFF LOADING ALONG
12.5	KZPRERC2797226 - ULUNDI TO MASHONA (LOCAL) FROM ULUNDI PLAZA TAXI RANK TURN RIGHT TO JOIN PRINCESS MAGOGO LOADING ALONG THE ROAD, PASS MAHLABATHINI PRIMARY SCHOOL TURN PROCEED TO ST. FRANCIS HOSPITAL AND TURN BACK TO ULUNDI PLAZA T.	I RIGHT 1	TO JOIN P702 LOADING AND OFF LOADING ALONG THE ROAD
12.6	KZPRERC2797275 - ULUNDI TO NKONJENI (LOCAL) FROM ULUNDI PLAZA TAXI RANK TURN RIGHT TO JOIN PRINCESS MAGOGO JOIN P244/MAYIWANE-MASHONA JUNCTION TURN RIGHT WITH D1721 TO NH PROCEED TO KWAPHINDANGENE RESERVE LOADING AND OFF LOADING AI LOADING ALONG THE ROAD, PROCEED WITH D1717 TO VEZUNYAWO AND RANK USING THE SAME ROUTE.	KONJENI LONG TH	HOSPITAL LOADING AND OFF LOADING ALONG THE ROAD HE ROAD, PROCEED TO KWANGILAZI STORE LOADING AND OFF
12.7	KZPRERC2797324 - ULUNDI TO NHLAZATSHE (LOCAL) FROM ULUNDI PLAZA TAXI RANK TURN RIGHT TO JOIN PRINCESS MAGOGO LEFT WITH P244 PROCEED TO MHLAHLANE RESERVE LOADING AND OFF LO NHLAZATSHE RESERVE LOADING AND OFF LOADING ALONG THE ROAD AN	DADING A	ALONG THE ROAD, PASS THWASANE HIGH SCHOOL PROCEED TO
12.8	KZPRERC2797373 - ULUNDI TO XOLO \ LOMO (LOCAL) FROM ULUNDI PLAZA TAXI RANK TURN RIGHT TO JOIN PRINCESS MAGOGO RIGHT TO JOIN P702 PROCEED AND PASS MASHONA, PASS ST FRANSIS, PA ROAD AND PROCEED TO XOLO LOADING AND OFF LOADING ALONG THE R ALONG THE ROAD AND TURN LEFT TO XASANA RESERVE LOADING AND OF LOMO RESERVE LOADING AND OFF LOADING ALONG THE ROAD, PROCEED PROCEED WITH P702 AND PASS LOMO CLINIC LOADING AND OFF LOADING WITHP702 LOADING AND OFF LOADING ALONG THE ROAD AND TURN BACK	ASS KWA OAD PR F LOADI TO ISIPI ALONG	NUTHELA RESERVE, LOADING AND OFF LOADING ALONG THE OCEED TO ISPHIVA RESERVELOMO LOADING AND OFF LOADING NG ALONG THE ROAD.AND TURN BACK TO P702 PROCEED TO HIVA RESERVE LOADING AND OFF LOADING ALONG THE ROAD THE ROAD AND PASS MTHUNZIWOXOLO SCHOOL PROCEED
12.9	KZPRERC2797422 - ULUNDI TO NTANDAKUWELA (LOCAL). FROM ULUNDI PLAZA TAXI RANK TURN RIGHT TO JOIN PRINCESS MAGOGO RIGHT TO JOIN P702 AND PROCEED TO NTANDAKUWELA RESERVE LOADIN RESERVE LOADING AND OFF LOADING ALONG THE ROAD, PROCEED TO SA ALONG THE ROAD AND TURN BACK TO ULUNDI –PLAZA TAXI RANK USING T	IG AND C	OFF LOADING ALONG THE ROAD, PROCEED TO MANEKWANE NE RESERVE LOADING AND OFF LOADING AND OFF LOADING
12.10	KZPRERC2797471 - ULUNDI TO WELA (LOCAL) FROM ULUNDI-PLAZA TAXI RANK TURN RIGHT TO JOIN PRINCESS MAGOOG WITH P702 AND TURN RIGHT TO WELA RESERVE LOADING AND OFF LOADIN WITH SAME ROUTE TO ULUNDI-PLAZA TAXI RANK.		
12.11	KZPRERC2797520 - ULUNDI TO ZONDELA (LOCAL) FROM ULUNDI – PLAZA TAXI RANK TURN LEFT TO JOIN PRINCESS MAGOGO JOIN KING MPANDE STREET, PASS KING MAGEBA PUBLIC SCHOOL AND BAI		
12.12	KZPRERC2797569 - ULUNDI TO THOKOZA (LOCAL) FROM ULUNDI – PLAZA TAXI RANK TURN RIGHT TO JOIN PRINCESS MAGOG KING CETSHWAYO HIGHWAY\P700 TURN RIGHT TOWARDS THENGISANGAY LOADING ALONG THE ROAD PROCEED TO THOKOZA RESERVE AND RETUR	E PRIMA	RY SCHOOL AND PASS THOKOZA STORE LOADING AND OFF
12.13	KZPRERC2797618 - ULUNDI TO EZIHLABENI (LOCAL) FROM ULUNDI-PLAZA TAXI RANK TURN RIGHT TO JOIN PRINCESS MAGOGO JOIN KING CETSHWAYO\P700 PASS ONDINI MUSEUM TURN LEFT TO NDAYII ULUNDI PLAZA TAXI RANK WITH SAME ROUTE.		



LGKZNG33-2022-NOV

REGION: ALL

KZPRERC2797667 - ULUNDI TO NHLUNGWANE (LOCAL)
FROM ULUNDI - PLAZA TAXI RANK TURN RIGHT TO JOIN PRINCESS MAGOGO AND TURN LEFT TO JOIN KING CETSHWAYO HIGHWAY \P700 PASS
NQUNQE PRIMARY SCHOOL, PASS MLABA TRIBAL AUTHORITY SCHOOL, TURN LEFT TO NTILINGWE RESERVE LOADING AND OFF LOADING ALONG
THE ROAD AND TURN BACK TO P700 TURN LEFT TO KWATHUTHU, PROCEED TO NKONJANE LOADING AND OFF LOADING ALONG THE ROAD, AND
TURN BACK TO P700, TURN LEFT TO NTABANKULU RESERVE LOADING AND OFF LOADING ALONG THE ROAD. TURN BACK TO P700 PROCEED TO
DINDI RESERVE WITH P700 LOADING AND OFF LOADING ALONG THE ROAD, TURN RIGHT WITH D1702 TO NJOMELWANE RESERVE LOADING AND OFF
LOADING ALONG THE ROAD AND TURN BACK TO P700 PROCEED AND PASS NHLUNGWANE HIGH SCHOOL TURN LEFT TO ZILULWANE RESERVE
LOADING ALONG THE ROAD AND BACK TO P700 PROCEED AND TURN RIGHT WITH D1733 TO NOULWANE RESERVE LOADING AND OFF
LOADING ALONG THE ROAD AND BACK TO P700 PROCEED AND TURN LEFT WITH HLUSHWANA PRIMARY SCHOOL TO BHEKIMBAZO RESERVE AND
BACK TO ULUNDI-PLAZA TAXI RANK USING THE SAME ROUTE. 12.14

BACK TO ULUNDI-PLAZA TAXI RANK USING THE SAME ROUTE

KZPRERC2797716 - ULUNDI TO OKHUKHO (LOCAL) FROM ULUNDI PLAZA TAXI RANK TURN RIGHT TO JOIN PRINCESS MAGOGO STREET, AND TURN LEFT TO JOIN KING DINIZULU HIGHWAY AND TURN LEFT TO KING CETSHWAYO\P700 PASS MGABABA RESERVE LOADING AND OFF LOADING ALONG THE ROAD PROCEED TO OKHUKHO MINE AND TURN BACK TO ULUNDI PLAZA TAXI RANK USING THE SAME ROUTE.

12.16

12.15

KZPRERC2797765 - ULUNDI TO DUMANENI (LOCAL) FROM ULUNDI PLAZA TAXI RANK TURN RIGHT TO JOIN PRINCESS MAGOGO STREET AND TURN LEFT TO KING CETSHWAYO\P700 AND TURN RIGHT TO DUMANENI RESERVE LOADING AND OFF LOADING ALONG THE ROAD PASS TSHENILOLWAZI SCHOOL PROCEED TO DUMANENI AND PASS KWAMAYISE STORE AND PROCEED TO EKUJULENI SCHOOL AND TURN BACK TO ULUNDI-PLAZA TAXI RANK USING THE SAME ROUTE

12.17 KZPRERC2797814 - ULUNDI TO HLOPHEKHULU (LOCAL)

FROM ULUNDI-PLAZA TAXI RANK TURN RIGHT TO PRINCESS MAGOGO STREET AND TURN LEFT TO KING DINIZULU HIGHWAY AND TURN LEFT TO KING CETSHWAYO AND TURN LEFT WITH D1700 PROCEED TO HLOPHEKHULU TURN RIGHT TO D1715 PASS KWAGIJIMA STORE AND TURN BACK AND TURN BACK AND TURN BACK AT HLOPHEKHULU RESERVE AND TURN BACK TO ULUNDI-PLAZA TAXI RANK USING THE SAME ROUTE.

12.18

KZPRERC2797863 - ULUNDI TO KWACEZA (LOCAL)
FROM ULUNDI PLAZA TAXI RANK ASSOCIATION TURN RIGHT TO JOIN PRINCESS MAGOGO STREET AND TURN RIGHT TO JOIN KING DINUZULU
HIGHWAY PROCEED TO JOIN P522,PROCEED TO MADAKA RESERVE LOADING AND OFF LOADING ALONG THE ROAD, PROCEED TO NDINDE RESERVE
LOADING AND OFF LOADING ALONG THE ROAD, PROCEED TO MAME RESERVE, LOADING AND OFF LOADING ALONG THE ROAD PROCEED WITH
P52/R66 AND TURN LEFT WITH P487 TO KWACEZA PROCEED TO PHANGODE RESERVE LOADING AND OFF LOADIND ALONG THE ROAD, PROCEED
TO EZIMFABENI RESERVE LOADING AND OFF LOADING ALONG THE ROAD, PROCEED ROAD, PROCEED TO DAMBA RESERVE LOADING AND OFF LOADING ALONG THE ROAD, PROCEED TO MILONGA RESERVE LOADING AND OFF LOADING AND HOSPITAL AND TURN BACK TO CEZA HOSPITAL, PROCEED TO MPHONGOZINI SCHOOL LOADING AND OFF LOADING ALONG THE ROAD AND BACK TO ULUNDI PLAZA TAXI RANK USING THE SAME ROUTE.

12.19

KZPRERC2797912 - ULUNDI TO ISITETEMUN IDLEBE (LOCAL)
FROM ULUNDI-TAXI RANK AND TURN RIGHT TO JOIN PRINCESS MAGOGO STREET AND TURN RIGHT TO JOIN KING DINIZULU HIGHWAY AND TURN
LEFT TO JOIN P244 AND PROCEED PASS NKONJENI AREA, AND PROCEED TO MHLAHLANE RESERVE AND TURN RIGHT TO JOIN P704 PROCEED TO
KWAMAHLEZA RESERVE AND TURN RIGHT TO JOIN 2292, PROCEED TO GOQO RESERVE, PROCEED TO KWANGENETSHENI RESERVE AND TURN BACK
TO JOIN P704, PROCEED AND PASS IDLEBE STORE AND TURN RIGHT TO D1718, PASS IDLEBE SCHOOL AND TURN RIGHT WITH 2293 PROCEED TO
OGODWENI RESERVE PROCEED TO D1718 AND TURN RIGHT WITH P704 PASS MWELASE PRIMARY SCHOOL PROCEED TO MLOVU RESERVE AND
TURN BACK WITH P704 AND TURN RIGHT WITH D1719 TO ISITETEMU RESERVE LOADING AND OFF LOADING ALONG THE ROAD AND TURN BACK TO
ULUNDI -PLAZA TAXI RANK USING THE SAME ROUTE.

12.20 KZPRERC2797961 - ULUNDI TO OSUTHU (LOCAL)

TO FROM ULUNDI PLAZA TAXI RANK TURN RIGHT TO JOIN PRINCESS MAGOGO STREET AND TURN RIGHT TO JOIN KING DINIZULU HIGHWAY PROCEED TO P522 PASS NDINDE RESERVE PROCEED PASS KWAMAME TURN LEFT WITH D1820 TO OSUTU RESERVE LOADING AND OFF LOADING ALONG THE ROAD PROCEED PASS SONKESHANA PRIMARY SCHOOL LOADING AND OFF LOADING ALONG THE ROAD ,PROCEED AND PASS OSUTHU SCHOOL LOADING AND OFF LOADING ALONG THE ROAD PROCEED AND PASS QUEEN KAMSWELI SCHOOL LOADING AND OFF LOADING ALONG THE ROAD AND PROCEED TO OSUTHU TAXI RANK LOADING AND OFF LOADING ALONG THE ROAD AND TURN BACK TO ULUNDI PLAZA TAXI RANK USING THE SAME ROUTE

12.21

KZPRERC2798010 - ULUNDI TO ESIGODIPHOLA (LOCAL)
FROM ULUNDI PLAZA TAXI RANK AND TURN RIGHT TO JOIN PRINCESS MAGOGO STREET AND TURN LEFT TO JOIN KING DINIZULU HIGHWAY AND
TURN RIGHT TO JOIN R34 LOADING AND OFF LOADING ALONG THE ROAD PROCEED AND PASS MAKHOSINI RESERVE AND TURN RIGHT TO
LANDULWAZI PRIMARY SCHOOL AND PROCEED TO ESIGODIPHOLA RESERVE LOADING AND OFF LOADING ALONG THE ROAD, PROCEED AND PASS
LANDULWAZI PRIMARY SCHOOL LOADING AND OFF LOADING ALONG THE ROAD AND TURN BACK TO ULUNDI PLAZA TAXI RANK USING THE SAME ROUTE DETAILED

KZPRERC2798059 - ULUNDI TO DENNY DALTON (LOCAL) FROM ULUNDI PLAZA TAXI RANK AND TURN RIGHT TO JOIN PRINCESS MAGOGO STREET AND TURN LEFT TO JOIN KING DINIZULU HIGHWAY PROCEED TO ULUNDI 19 WITH P52 AND TURN HIGHT TO JOIN PHINCESS MAGGIGS STREET AND TURN LEFT TO JOIN KING DINIZULU HIGHWAY
PROCEED TO ULUNDI 19 WITH P52 AND TURN RIGHT TO JOIN R34, PROCEED TO EMAKHOSINI RESERVE LOADING AND OFF LOADING ALLONG THE
PROCEED AND CROSS MAPHOMA BRIDGE PASS MPOFAZANA CRÈCHE PROCEED TO P47 AND TURN RIGHT TO DENNY DALTON PASS MDUMEZWENI
STORE LOADING AND OFF LOADING ALONG THE ROAD PROCEED AND TURN RIGHT WITH PASS BUHLEBELANGA SCHOOL LOADING AND OFF
LOADING ALONG THE ROAD AND TURN LEFT PASS MPUNGAMHLOPHE POLICE STATION LOADING AND OFF LOADING ALONG THE ROAD PASS
PENTECOSTAL CHURCH LOADING AND OFF LOADING ALONG THE ROAD PROCEED WITH D 3142 LOADING AND OFF LOADING ALONG THE ROAD AND TURN LEFT WITH D 3144 PROCEED TO EZIBOMVU RESERVE AND TURN BACK TO ULUNDI-PLAZA TAXI RANK USING THE SAME ROUTE

12.23

KZPRERC2798108 - ULUNDI TO BABANANGO (LOCAL DISTANCE)
FROM ULUNDI – PLAZA TAXI RANK AND TURN RIGHT TO JOIN PRINCESS MAGOGO STREET AND TURN LEFT TO JOIN KING DINIZULU HIGHWAY, AND
PROCEED TO ULUNDI 19 WITH R 66 TO JOIN R34 PASS EMAKHOSINI RESERVE AND TURN LEFT TO BABANANGO RESERVE WITH P432 LOADING AND
OFF LOADING ALONG THE ROAD PROCEED WITH P432 TO BABANAGO PASS KONINGSDAL FARM PROCEED AND CROSS MPEMBENI BRIDGE
PROCEED TO P250,LOADING AND OFF LOADING ALONG THE ROAD TURN RIGHT TO JOIN P48 PROCEED TO BABANANGO LOADING AND OFF LOADING ALONG THE ROAD, PASS BABANANGO VILLAGE PROCEED TO BABANANGO TAXI RANK AND TURN BACK TO ULUNDI -PLAZA TAXI RANK USING THE

KZPRERC2798157 - ULUNDI VIA KWACEZA TO VRYHEID (LONG DISTANCE) 12.24

FROM ULUNDI-PLAZA TAXI RANK TURN RIGHT TO JOIN PRINCESS MAGOGO STREET AND TURN RIGHT TO JOIN KING DINIZULU HIGHWAY PROCEED TO JOIN P522, PROCEED TO MADAKA RESERVE LOADING AND OFF LOADING ALONG THE ROAD, PROCEED TO NDINDE RESERVE LOADING AND OFF LOADING ALONG THE ROAD, PROCEED TO MAME RESERVE, LOADING AND OFF LOADING ALONG THE ROAD PROCEED WITH P522\ R66 AND TURN LOADING ALONG THE HOAD, PROCEED TO MAME RESERVE, LOADING AND OFF LOADING ALONG THE HOAD PROCEED WITH PS221 466 AND TURN LEFT TO KWA-CEZA PROCEED TO PHANGODE RESERVE, LOADING AND OFF LOADING ALONG THE ROAD, PROCEED TO EZIMFABENI RESERVE, LOADING AND OFF LOADING ALONG THE ROAD, PROCEED TO DAMBA RESERVE LOADING ALONG THE ROAD, PROCEED TO DAMBA RESERVE LOADING AND OFF LOADING ALONG THE ROAD, PROCEED TO NHLONGA RESERVE LOADING AND OFF LOADING ALONG THE ROAD, PROCEED TO KWA-BRUSH RESERVE LOADING AND OFF LOADING AND TURN BACK TO KWADUVELA USING THE SAME ROUTE.

12.25



12	.26	KZPRERC2798304 - ULUNDI TO DUNDEE (LONG DISTANCE) FROM ULUNDI TAXI RANK TURN RIGHT TO JOIN PRINCESS MAGOGO AND TURN LEFT TO JOIN KING DINIZULU HIGHWAY JOIN R66, PROCEED TO ULUNDI19 AND TURN RIGHT TO JOIN R34 PROCEED AND TURN LEFT TO JOIN R33, TURN LEFT AND PROCEED WITH R33 TO DUNDEE AND TURN RIGHT TAXI RANK. OFFLOAD AND LOAD PASSENGERS BACK TO ULUNDI USING THE SAME ROUTE.
JOIN R34 PROCEED AND TURN LEFT TO JOIN R 33 AND TURN LEFT PROCEED AND TURN RIGHT AT BLOOD RIVER INTERSECTIC LEFT TO JOIN P483 TURN LEFT TO JOIN N11 TURN RIGHT TO JOIN ALLEN STREET JOIN MURCHISON STREET AND TURN TO NEV		KZPRERC2798353 - ULUNDI TO NEWCASTLE (LONG DISTANCE) FROM ULUNDI PLAZA TAXI RANK TURN RIGHT TO JOIN PRINCESS MAGOGO TURN LEFT TO JOIN KING DINUZULU HIGHWAY JOIN R66 TURN RIGHT TO JOIN R34 PROCEED AND TURN LEFT TO JOIN R 33 AND TURN LEFT PROCEED AND TURN RIGHT AT BLOOD RIVER INTERSECTION, PROCEED TURN LEFT TO JOIN P483 TURN LEFT TO JOIN N11 TURN RIGHT TO JOIN ALLEN STREET JOIN MURCHISON STREET AND TURN TO NEWCASTLE TAXI RANK USING VOORTREKKER STREET DROP PASSENGERS, PICK UP PASSENGERS AND RETURN TO ULUNDI USING THE SAME ROUTE.
12	.28	KZPRERC2798402 - ULUNDI TO LADYSMITH (LONG DISTANCE) FROM ULUNDI TAXI RANK TURN RIGHT TO JOIN PRINCESS MAGOGO STREET, TURN LEFT TO JOIN KING DINUZULU HIGHWAY, PROCEED TO ULUNDI 19 TURN RIGHT TO JOIN R34, PROCEED TO R33, PROCEED TO DUNDEE PROCEED TO R602, PROCEED TO N11 BECOMING NEWCASTLE ROAD, PROCEED TO LADYSMITH TAXI RANK ON QUEEN STREET OFF LOADING AND LOADING AND BACK TO ULUNDI USING THE SAME ROUTE.
12	.29	KZPRERC2798206 - ULUNDI VIA KWADUVELA TO JOHANNESBURG (LONG DISTANCE) FROM ULUNDI TAXI RANK TURN RIGHT TO JOIN PRINCESS MAGOGO STREET AND TURN RIGHT TO JOIN KING DINIZULU HIGHWAY AND TURN LEFT TO JOIN P522 PROCEED TO MADAKA RESERVE, PROCEED TO MAME RESERVE, PROCEED WITH P522/R66 AND TURN LEFT TO P487 TO KWACEZA PROCEED TO PHANGODE RESERVE, PROCEED TO EZIMFABENI RESERVE, PROCEED TO DLABANE RESERVE PROCEED, TO DAMBA RESERVE PROCEED TO NHLONGA RESERVE, PROCEED TO KWABRUSH RESERVE, TURN WITH D1722 TO RESERVE, PROCEED TO KWADUVELA RESERVE PROCEED TO THULASIZWEVCEZA HOSPITAL, PROCEED TO MONGOZINI SCHOOL PROCEED TO KWADUVELA LOADING PROCEED TO 4487, TURN RIGHT TO JOIN R34, AND TURN RIGHT TOWARDS VRYHEID, AND TURN LEFT TO JOIN R33 TURN RIGHT PROCEED TO JOIN N11 PROCEED TO VOLKRUST PROCEED TO R23, PROCEED TO N3, PROCEED TO M2 PROCEED TO JOIN RISSIK STREET PROCEED TO PARK CITY RANK, LOADING AND OFF LOADING ALONG THE ROAD AND TURN BACK TO ULUNDI USING THE SAME ROUTE.



LGKZNG33-2022-NOV

1)	Application Number: APP0143022	2)	Gazette Number: LGKZNG33-2022-NOV
3)	Applicant: M MKHWANAZI ID NO. 9012205966084 Association: MAHLABATHINI-ULUNDI TRANS. ASSOCIATION	4)	Applicant Address: P O BOX 8649 ULUNDI 3838
5)	Existing Licence Holder: NOT APPLICABLE ID NO. NOT APPLICABLE	6)	Existing Licence Holder Address: NOT APPLICABLE
l ′	Type of application: ADD AUTHORISATIONS/ROUTES	8)	Operating Licence Number: LGKZN0803000378
'	Vehicle Type: MINIBUS	10)	1 X 15 (SEATED) + 0 (STANDING)
11)	Region: ZULULAND		
12.1	KZPRERC2797030 - ULUNDI TO MABEDLANA (LOCAL) FROM ULUNDI PLAZA TAXI RANK TURN RIGHT TO JOIN PRINCESS MAGOGO GUMEDE STREET WHICH BECOMES UMKHULUTSHANE STREET AND TURN ' LOADING AND OFFLOADING ALONG THE ROAD, TURN RIGHT ON THE RESEI OFFLOADING ALONG THE ROAD AND TURN BACK TO ULUNDI PLAZA TAXI R.	TO JOIN RVOIR T	P734 ROAD TO NDLOVANE HIGH SCHOOL ROAD.GO STRAIGHT, ANKS TOWARDS MHLAHLANE RESERVE LOADING AND
12.2	KZPRERC2797079 - ULUNDI TO MKHAZANA (LOCAL) FROM ULUNDI PLAZA TAXI RANK TURN RIGHT TO JOIN PRINCESS MAGOGO LOADING ALONG THE ROAD STRAIGHT AND PASS MAQHINGA HIGH SCHOO BACK TOWARDS WHITE UMFOLOZI BRIDGE TOWARDS KWAMJIBHA RESERN ROUTE.	L TURN I	RIGHT TOWARDS GODLUMKHONTO PRIMARY SCHOOL AND TURN
12.3	KZPRERC2797128 - ULUNDI TO UNIT A (LOCAL) FROM ULUNDI PLAZA TAXI RANK TURN RIGHT TO JOIN PRINCESS MAGOGO MNYAMANA ROAD TURN LEFT TO JOIN MFOLOZI STREET AND TURN BACK T		
12.4	KZPRERC2797177 - ULUNDI TO UNIT C & D (LOCAL) FROM ULUNDI PLAZA TAXI RANK TURN RIGHT TO JOIN PRINCESS MAGOGO STREET AND TURN LEFT JOIN KING ZWELITHINI STREET PROCEED AND PASS UNIT C LOADING AND OFF LOADING ALONG THE ROAD PASS, PRINCE DABULAMANZI SCHOOL TURN RIGHT TO JOIN KING SHAKA STREET TO SECTION D AND TURN LEFT TO JOIN DR. DENNIS MADIDE STREET PROCEEDING TO EMTHONJANENI STREET LOADING AND OFF LOADING ALONG THE ROAD TURN RIGHT TO JON F.T MDLALOSE STREET LOADING AND OFF LOADING ALONG THE ROAD. TURN BACK TO ULUNDI PLAZA TAXI RANK USING THE SAME ROUTE.		
12.5	KZPRERC2797226 - ULUNDI TO MASHONA (LOCAL) FROM ULUNDI PLAZA TAXI RANK TURN RIGHT TO JOIN PRINCESS MAGOGO LOADING ALONG THE ROAD, PASS MAHLABATHINI PRIMARY SCHOOL TURN PROCEED TO ST. FRANCIS HOSPITAL AND TURN BACK TO ULUNDI PLAZA T.	RIGHT	TO JOIN P702 LOADING AND OFF LOADING ALONG THE ROAD
12.6	KZPRERC2797275 - ULUNDI TO NKONJENI (LOCAL) FROM ULUNDI PLAZA TAXI RANK TURN RIGHT TO JOIN PRINCESS MAGOGO JOIN P244MAYIWANE-MASHONA JUNCTION TURN RIGHT WITH D1721 TO NK PROCEED TO KWAPHINDANGENE RESERVE LOADING AND OFF LOADING AI LOADING ALONG THE ROAD, PROCEED WITH D1717 TO VEZUNYAWO AND RANK USING THE SAME ROUTE.	CONJENI LONG TH	HOSPITAL LOADING AND OFF LOADING ALONG THE ROAD HE ROAD, PROCEED TO KWANGILAZI STORE LOADING AND OFF
12.7	KZPRERC2797324 - ULUNDI TO NHLAZATSHE (LOCAL) FROM ULUNDI PLAZA TAXI RANK TURN RIGHT TO JOIN PRINCESS MAGOGO LEFT WITH P244 PROCEED TO MHLAHLANE RESERVE LOADING AND OFF LC NHLAZATSHE RESERVE LOADING AND OFF LOADING ALONG THE ROAD AN	DADING	ALONG THE ROAD, PASS THWASANE HIGH SCHOOL PROCEED TO
12.8	KZPRERC2797373 - ULUNDI TO XOLO \ LOMO (LOCAL) FROM ULUNDI PLAZA TAXI RANK TURN RIGHT TO JOIN PRINCESS MAGOGO RIGHT TO JOIN P702 PROCEED AND PASS MASHONA, PASS ST FRANSIS, PA ROAD AND PROCEED TO XOLO LOADING AND OFF LOADING ALONG THE RI ALONG THE ROAD AND TURN LEFT TO XASANA RESERVE LOADING AND OF LOMO RESERVE LOADING AND OFF LOADING ALONG THE ROAD, PROCEED PROCEED WITH P702 AND PASS LOMO CLINIC LOADING AND OFF LOADING WITHP702 LOADING AND OFF LOADING ALONG THE ROAD AND THE ROADING	ASS KWA OAD PR F LOADI TO ISIP ALONG	NUTHELA RESERVE, LOADING AND OFF LOADING ALONG THE OCEED TO ISPHIVA RESERVELLOMO LOADING AND OFF LOADING NIG ALONG THE ROAD.AND TURN BACK TO P702 PROCEED TO HIVA RESERVE LOADING AND OFF LOADING ALONG THE ROAD THE ROAD AND PASS MTHUNZIWOXOLO SCHOOL PROCEED
12.9	KZPRERC2797422 - ULUNDI TO NTANDAKUWELA (LOCAL). FROM ULUNDI PLAZA TAXI RANK TURN RIGHT TO JOIN PRINCESS MAGOGO RIGHT TO JOIN P702 AND PROCEED TO NTANDAKUWELA RESERVE LOADIN RESERVE LOADING AND OFF LOADING ALONG THE ROAD, PROCEED TO SA ALONG THE ROAD AND TURN BACK TO ULUNDI –PLAZA TAXI RANK USING T	G AND C	OFF LOADING ALONG THE ROAD, PROCEED TO MANEKWANE NE RESERVE LOADING AND OFF LOADING AND OFF LOADING
12.10	KZPRERC2797471 - ULUNDI TO WELA (LOCAL) FROM ULUNDI-PLAZA TAXI RANK TURN RIGHT TO JOIN PRINCESS MAGOOG WITH P702 AND TURN RIGHT TO WELA RESERVE LOADING AND OFF LOADIN WITH SAME ROUTE TO ULUNDI-PLAZA TAXI RANK.		
12.11	KZPRERC2797520 - ULUNDI TO ZONDELA (LOCAL) FROM ULUNDI – PLAZA TAXI RANK TURN LEFT TO JOIN PRINCESS MAGOGC JOIN KING MPANDE STREET, PASS KING MAGEBA PUBLIC SCHOOL AND BAG		
12.12	KZPRERC2797569 - ULUNDI TO THOKOZA (LOCAL) FROM ULUNDI – PLAZA TAXI RANK TURN RIGHT TO JOIN PRINCESS MAGOG KING CETSHWAYO HIGHWAYYP700 TURN RIGHT TOWARDS THENGISANGAY LOADING ALONG THE ROAD PROCEED TO THOKOZA RESERVE AND RETUR	E PRIMA	RY SCHOOL AND PASS THOKOZA STORE LOADING AND OFF
12.13	KZPRERC2797618 - ULUNDI TO EZIHLABENI (LOCAL) FROM ULUNDI-PLAZA TAXI RANK TURN RIGHT TO JOIN PRINCESS MAGOGO JOIN KING CETSHWAYO\P700 PASS ONDINI MUSEUM TURN LEFT TO NDAYIN ULUNDI PLAZA TAXI RANK WITH SAME ROUTE.		



LGKZNG33-2022-NOV

REGION: ALL

KZPRERC2797667 - ULUNDI TO NHLUNGWANE (LOCAL)
FROM ULUNDI - PLAZA TAXI RANK TURN RIGHT TO JOIN PRINCESS MAGOGO AND TURN LEFT TO JOIN KING CETSHWAYO HIGHWAY \P700 PASS
NQUNQE PRIMARY SCHOOL, PASS MLABA TRIBAL AUTHORITY SCHOOL, TURN LEFT TO NTILINGWE RESERVE LOADING AND OFF LOADING ALONG
THE ROAD AND TURN BACK TO P700 TURN LEFT TO KWATHUTHU, PROCEED TO NKONJANE LOADING AND OFF LOADING ALONG THE ROAD, AND
TURN BACK TO P700, TURN LEFT TO NTABANKULU RESERVE LOADING AND OFF LOADING ALONG THE ROAD. TURN BACK TO P700 PROCEED TO
DINDI RESERVE WITH P700 LOADING AND OFF LOADING ALONG THE ROAD ,TURN RIGHT WITH D1702 TO NJOMELWANE RESERVE LOADING AND OFF
LOADING ALONG THE ROAD AND TURN BACK TO P700 PROCEED AND PASS NHLUNGWANE HIGH SCHOOL TURN LEFT TO ZILULWANE RESERVE
LOADING ALONG THE ROAD AND BACK TO P700 PROCEED AND TURN RIGHT WITH D1733 TO NOULWANE RESERVE LOADING AND OFF
LOADING ALONG THE ROAD AND BACK TO P700 PROCEED AND TURN LEFT WITH HLUSHWANA PRIMARY SCHOOL TO BHEKIMBAZO RESERVE AND
BACK TO ULUNDI-PLAZA TAXI RANK USING THE SAME ROUTE. 12.14

BACK TO ULUNDI-PLAZA TAXI RANK USING THE SAME ROUTE

12.15 KZPRERC2797716 - ULUNDI TO OKHUKHO (LOCAL)

FROM ULUNDI PLAZA TAXI RANK TURN RIGHT TO JOIN PRINCESS MAGOGO STREET, AND TURN LEFT TO JOIN KING DINIZULU HIGHWAY AND TURN LEFT TO KING CETSHWAYO\P700 PASS MGABABA RESERVE LOADING AND OFF LOADING ALONG THE ROAD PROCEED TO OKHUKHO MINE AND TURN BACK TO ULUNDI PLAZA TAXI RANK USING THE SAME ROUTE.

12.16

KZPRERC2797765 - ULUNDI TO DUMANENI (LOCAL) FROM ULUNDI PLAZA TAXI RANK TURN RIGHT TO JOIN PRINCESS MAGOGO STREET AND TURN LEFT TO KING CETSHWAYO\P700 AND TURN RIGHT TO DUMANENI RESERVE LOADING AND OFF LOADING ALONG THE ROAD PASS TSHENILOLWAZI SCHOOL PROCEED TO DUMANENI AND PASS KWAMAYISE STORE AND PROCEED TO EKUJULENI SCHOOL AND TURN BACK TO ULUNDI-PLAZA TAXI RANK USING THE SAME ROUTE

KZPRERC2797814 - ULUNDI TO HLOPHEKHULU (LOCAL) 12.17

FROM ULUNDI-PLAZA TAXI RANK TURN RIGHT TO PRINCESS MAGOGO STREET AND TURN LEFT TO KING DINIZULU HIGHWAY AND TURN LEFT TO KING CETSHWAYO AND TURN LEFT WITH D1700 PROCEED TO HLOPHEKHULU TURN RIGHT TO D1715 PASS KWAGIJIMA STORE AND TURN BACK AND TURN BACK AND TURN BACK AT HLOPHEKHULU RESERVE AND TURN BACK TO ULUNDI-PLAZA TAXI RANK USING THE SAME ROUTE.

12.18

KZPRERC2797863 - ULUNDI TO KWACEZA (LOCAL)
FROM ULUNDI PLAZA TAXI RANK ASSOCIATION TURN RIGHT TO JOIN PRINCESS MAGOGO STREET AND TURN RIGHT TO JOIN KING DINUZULU
HIGHWAY PROCEED TO JOIN P522,PROCEED TO MADAKA RESERVE LOADING AND OFF LOADING ALONG THE ROAD, PROCEED TO NDINDE RESERVE
LOADING AND OFF LOADING ALONG THE ROAD, PROCEED TO MAME RESERVE, LOADING AND OFF LOADING ALONG THE ROAD PROCEED WITH
P52/R66 AND TURN LEFT WITH P487 TO KWACEZA PROCEED TO PHANGODE RESERVE LOADING AND OFF LOADIND ALONG THE ROAD, PROCEED
TO EZIMFABENI RESERVE LOADING AND OFF LOADING ALONG THE ROAD, PROCEED ROAD, PROCEED TO DAMBA RESERVE LOADING AND OFF LOADING ALONG THE ROAD, PROCEED TO MILONGA RESERVE LOADING AND OFF LOADING AND HOSPITAL AND TURN BACK TO CEZA HOSPITAL, PROCEED TO MPHONGOZINI SCHOOL LOADING AND OFF LOADING ALONG THE ROAD AND BACK TO ULUNDI PLAZA TAXI RANK USING THE SAME ROUTE.

12.19

KZPRERC2797912 - ULUNDI TO ISITETEMUN IDLEBE (LOCAL)
FROM ULUNDI-TAXI RANK AND TURN RIGHT TO JOIN PRINCESS MAGOGO STREET AND TURN RIGHT TO JOIN KING DINIZULU HIGHWAY AND TURN
LEFT TO JOIN P244 AND PROCEED PASS NKONJENI AREA, AND PROCEED TO MHLAHLANE RESERVE AND TURN RIGHT TO JOIN P704 PROCEED TO
KWAMAHLEZA RESERVE AND TURN RIGHT TO JOIN 2292, PROCEED TO GOQO RESERVE, PROCEED TO KWANGENETSHENI RESERVE AND TURN BACK
TO JOIN P704, PROCEED AND PASS IDLEBE STORE AND TURN RIGHT TO D1718, PASS IDLEBE SCHOOL AND TURN RIGHT WITH 2293 PROCEED TO
OGODWENI RESERVE PROCEED TO D1718 AND TURN RIGHT WITH P704 PASS MWELASE PRIMARY SCHOOL PROCEED TO MLOVU RESERVE AND
TURN BACK WITH P704 AND TURN RIGHT WITH D1719 TO ISITETEMU RESERVE LOADING AND OFF LOADING ALONG THE ROAD AND TURN BACK TO
ULUNDI -PLAZA TAXI RANK USING THE SAME ROUTE.

12.20 KZPRERC2797961 - ULUNDI TO OSUTHU (LOCAL)

TO FROM ULUNDI PLAZA TAXI RANK TURN RIGHT TO JOIN PRINCESS MAGOGO STREET AND TURN RIGHT TO JOIN KING DINIZULU HIGHWAY PROCEED TO P522 PASS NDINDE RESERVE PROCEED PASS KWAMAME TURN LEFT WITH D1820 TO OSUTU RESERVE LOADING AND OFF LOADING ALONG THE ROAD PROCEED PASS SONKESHANA PRIMARY SCHOOL LOADING AND OFF LOADING ALONG THE ROAD ,PROCEED AND PASS OSUTHU SCHOOL LOADING AND OFF LOADING ALONG THE ROAD PROCEED AND PASS QUEEN KAMSWELI SCHOOL LOADING AND OFF LOADING ALONG THE ROAD AND PROCEED TO OSUTHU TAXI RANK LOADING AND OFF LOADING ALONG THE ROAD AND TURN BACK TO ULUNDI PLAZA TAXI RANK USING THE SAME ROUTE

12.21

KZPRERC2798010 - ULUNDI TO ESIGODIPHOLA (LOCAL)
FROM ULUNDI PLAZA TAXI RANK AND TURN RIGHT TO JOIN PRINCESS MAGOGO STREET AND TURN LEFT TO JOIN KING DINIZULU HIGHWAY AND
TURN RIGHT TO JOIN R34 LOADING AND OFF LOADING ALONG THE ROAD PROCEED AND PASS MAKHOSINI RESERVE AND TURN RIGHT TO
LANDULWAZI PRIMARY SCHOOL AND PROCEED TO ESIGODIPHOLA RESERVE LOADING AND OFF LOADING ALONG THE ROAD, PROCEED AND PASS
LANDULWAZI PRIMARY SCHOOL LOADING AND OFF LOADING ALONG THE ROAD AND TURN BACK TO ULUNDI PLAZA TAXI RANK USING THE SAME ROUTE DETAILED

KZPRERC2798059 - ULUNDI TO DENNY DALTON (LOCAL) FROM ULUNDI PLAZA TAXI RANK AND TURN RIGHT TO JOIN PRINCESS MAGOGO STREET AND TURN LEFT TO JOIN KING DINIZULU HIGHWAY PROCEED TO ULUNDI 19 WITH P52 AND TURN HIGHT TO JOIN PHINCESS MAGGIGS STREET AND TURN LEFT TO JOIN KING DINIZULU HIGHWAY
PROCEED TO ULUNDI 19 WITH P52 AND TURN RIGHT TO JOIN R34, PROCEED TO EMAKHOSINI RESERVE LOADING AND OFF LOADING ALLONG THE
PROCEED AND CROSS MAPHOMA BRIDGE PASS MPOFAZANA CRÈCHE PROCEED TO P47 AND TURN RIGHT TO DENNY DALTON PASS MDUMEZWENI
STORE LOADING AND OFF LOADING ALONG THE ROAD PROCEED AND TURN RIGHT WITH PASS BUHLEBELANGA SCHOOL LOADING AND OFF
LOADING ALONG THE ROAD AND TURN LEFT PASS MPUNGAMHLOPHE POLICE STATION LOADING AND OFF LOADING ALONG THE ROAD PASS
PENTECOSTAL CHURCH LOADING AND OFF LOADING ALONG THE ROAD PROCEED WITH D 3142 LOADING AND OFF LOADING ALONG THE ROAD AND TURN LEFT WITH D 3144 PROCEED TO EZIBOMVU RESERVE AND TURN BACK TO ULUNDI-PLAZA TAXI RANK USING THE SAME ROUTE

12.23

KZPRERC2798108 - ULUNDI TO BABANANGO (LOCAL DISTANCE)
FROM ULUNDI – PLAZA TAXI RANK AND TURN RIGHT TO JOIN PRINCESS MAGOGO STREET AND TURN LEFT TO JOIN KING DINIZULU HIGHWAY, AND
PROCEED TO ULUNDI 19 WITH R 66 TO JOIN R34 PASS EMAKHOSINI RESERVE AND TURN LEFT TO BABANANGO RESERVE WITH P432 LOADING AND
OFF LOADING ALONG THE ROAD PROCEED WITH P432 TO BABANAGO PASS KONINGSDAL FARM PROCEED AND CROSS MPEMBENI BRIDGE
PROCEED TO P250,LOADING AND OFF LOADING ALONG THE ROAD TURN RIGHT TO JOIN P48 PROCEED TO BABANANGO LOADING AND OFF LOADING ALONG THE ROAD, PASS BABANANGO VILLAGE PROCEED TO BABANANGO TAXI RANK AND TURN BACK TO ULUNDI -PLAZA TAXI RANK USING THE

KZPRERC2798157 - ULUNDI VIA KWACEZA TO VRYHEID (LONG DISTANCE) 12.24

FROM ULUNDI-PLAZA TAXI RANK TURN RIGHT TO JOIN PRINCESS MAGOGO STREET AND TURN RIGHT TO JOIN KING DINIZULU HIGHWAY PROCEED TO JOIN P522, PROCEED TO MADAKA RESERVE LOADING AND OFF LOADING ALONG THE ROAD, PROCEED TO NDINDE RESERVE LOADING AND OFF LOADING ALONG THE ROAD, PROCEED TO MAME RESERVE, LOADING AND OFF LOADING ALONG THE ROAD PROCEED WITH P522\ R66 AND TURN LOADING ALONG THE HOAD, PROCEED TO MAME RESERVE, LOADING AND OFF LOADING ALONG THE HOAD PROCEED WITH PS221 466 AND TURN LEFT TO KWA-CEZA PROCEED TO PHANGODE RESERVE, LOADING AND OFF LOADING ALONG THE ROAD, PROCEED TO EZIMFABENI RESERVE, LOADING AND OFF LOADING ALONG THE ROAD, PROCEED TO DAMBA RESERVE LOADING ALONG THE ROAD, PROCEED TO DAMBA RESERVE LOADING AND OFF LOADING ALONG THE ROAD, PROCEED TO NHLONGA RESERVE LOADING AND OFF LOADING ALONG THE ROAD, PROCEED TO KWA-BRUSH RESERVE LOADING AND OFF LOADING AND TURN BACK TO KWADUVELA USING THE SAME ROUTE.

12.25



	12.26	KZPRERC2798304 - ULUNDI TO DUNDEE (LONG DISTANCE) FROM ULUNDI TAXI RANK TURN RIGHT TO JOIN PRINCESS MAGOGO AND TURN LEFT TO JOIN KING DINIZULU HIGHWAY JOIN R66, PROCEED TO ULUNDII9 AND TURN RIGHT TO JOIN R34 PROCEED AND TURN LEFT TO JOIN R33, TURN LEFT AND PROCEED WITH R33 TO DUNDEE AND TURN RIGHT TAXI RANK. OFFLOAD AND LOAD PASSENGERS BACK TO ULUNDI USING THE SAME ROUTE.
JOIN R34 PROCEED AND TURN LEFT TO JOIN R 33 AND TURN LEFT PROCEED AND TURN RIGHT AT BLOOD RIVER INTE LEFT TO JOIN P483 TURN LEFT TO JOIN N11 TURN RIGHT TO JOIN ALLEN STREET JOIN MURCHISON STREET AND TUR		KZPRERC2798353 - ULUNDI TO NEWCASTLE (LONG DISTANCE) FROM ULUNDI PLAZA TAXI RANK TURN RIGHT TO JOIN PRINCESS MAGOGO TURN LEFT TO JOIN KING DINUZULU HIGHWAY JOIN R66 TURN RIGHT TO JOIN R34 PROCEED AND TURN LEFT TO JOIN R 33 AND TURN LEFT PROCEED AND TURN RIGHT AT BLOOD RIVER INTERSECTION, PROCEED TURN LEFT TO JOIN P483 TURN LEFT TO JOIN N11 TURN RIGHT TO JOIN ALLEN STREET JOIN MURCHISON STREET AND TURN TO NEWCASTLE TAXI RANK USING VOORTREKKER STREET DROP PASSENGERS, PICK UP PASSENGERS AND RETURN TO ULUNDI USING THE SAME ROUTE.
	12.28	KZPRERC2798402 - ULUNDI TO LADYSMITH (LONG DISTANCE) FROM ULUNDI TAXI RANK TURN RIGHT TO JOIN PRINCESS MAGOGO STREET, TURN LEFT TO JOIN KING DINUZULU HIGHWAY, PROCEED TO ULUNDI 19 TURN RIGHT TO JOIN R34, PROCEED TO R33, PROCEED TO DUNDEE PROCEED TO R602, PROCEED TO N11 BECOMING NEWCASTLE ROAD, PROCEED TO LADYSMITH TAXI RANK ON QUEEN STREET OFF LOADING AND LOADING AND BACK TO ULUNDI USING THE SAME ROUTE.
	12.29	KZPRERC2798206 - ULUNDI VIA KWADUVELA TO JOHANNESBURG (LONG DISTANCE) FROM ULUNDI TAXI RANK TURN RIGHT TO JOIN PRINCESS MAGOGO STREET AND TURN RIGHT TO JOIN KING DINIZULU HIGHWAY AND TURN LEFT TO JOIN PS22 PROCEED TO MADAKA RESERVE, PROCEED TO MAME RESERVE, PROCEED WITH PS22/R66 AND TURN LEFT TO P487 TO KWACEZA PROCEED TO PHANGODE RESERVE, PROCEED TO EZIMFABENI RESERVE, PROCEED TO DLABANE RESERVE PROCEED, TO DAMBA RESERVE PROCEED TO NHLONGA RESERVE, PROCEED TO KWABRUSH RESERVE, TURN WITH D1722 TO RESERVE, PROCEED TO KWADUVELA RESERVE PROCEED TO THULASIZWEVCEZA HOSPITAL, PROCEED TO MHONGOZINI SCHOOL PROCEED TO HOWADUVELA LOADING PROCEED TO P487, TURN RIGHT TO JOIN R34, AND TURN RIGHT TOWARDS VRYHEID, AND TURN LEFT TO JOIN R33 TURN RIGHT PROCEED TO JOIN N11 PROCEED TO VOLKRUST PROCEED TO R23, PROCEED TO N3, PROCEED TO M2 PROCEED TO JOIN RISSIK STREET PROCEED TO PARK CITY RANK, LOADING AND DEFLOADING ALONG THE ROAD AND TURN REGRET TO JULIN RISSIK THE SAME ROUTE



LGKZNG33-2022-NOV

1)	Application Number: APP0143029	2)	Gazette Number: LGKZNG33-2022-NOV
3)	Applicant: S NKOSI ID NO. 5610125759085 Association: MAHLABATHINI-ULUNDI TRANS. ASSOCIATION	4)	Applicant Address: P O BOX 1314 ULUNDI 3838
5)	Existing Licence Holder: NOT APPLICABLE ID NO. NOT APPLICABLE	6)	Existing Licence Holder Address: NOT APPLICABLE
7)	Type of application: ADD AUTHORISATIONS/ROUTES	8)	Operating Licence Number: LGKZN0803001400
9)	Vehicle Type: MINIBUS	10)	1 X 15 (SEATED) + 0 (STANDING)
11)	Region: ZULULAND		
12.1	KZPRERC2797030 - ULUNDI TO MABEDLANA (LOCAL) FROM ULUNDI PLAZA TAXI RANK TURN RIGHT TO JOIN PRINCESS MAGOGO GUMEDE STREET WHICH BECOMES UMKHULUTSHANE STREET AND TURN ' LOADING AND OFFLOADING ALONG THE ROAD, TURN RIGHT ON THE RESEI OFFLOADING ALONG THE ROAD AND TURN BACK TO ULUNDI PLAZA TAXI R.	TO JOIN RVOIR T	P734 ROAD TO NDLOVANE HIGH SCHOOL ROAD.GO STRAIGHT, ANKS TOWARDS MHLAHLANE RESERVE LOADING AND
12.2	KZPRERC2797079 - ULUNDI TO MKHAZANA (LOCAL) FROM ULUNDI PLAZA TAXI RANK TURN RIGHT TO JOIN PRINCESS MAGOGO LOADING ALONG THE ROAD STRAIGHT AND PASS MAQHINGA HIGH SCHOO BACK TOWARDS WHITE UMFOLOZI BRIDGE TOWARDS KWAMJIBHA RESERV ROUTE.	L TURN I	RIGHT TOWARDS GODLUMKHONTO PRIMARY SCHOOL AND TURN
12.3	KZPRERC2797128 - ULUNDI TO UNIT A (LOCAL) FROM ULUNDI PLAZA TAXI RANK TURN RIGHT TO JOIN PRINCESS MAGOGO MNYAMANA ROAD TURN LEFT TO JOIN MFOLOZI STREET AND TURN BACK T		
12.4	KZPRERC2797177 - ULUNDI TO UNIT C & D (LOCAL) FROM ULUNDI PLAZA TAXI RANK TURN RIGHT TO JOIN PRINCESS MAGOGO PASS UNIT C LOADING AND OFF LOADING ALONG THE ROAD PASS, PRINCE SECTION D AND TURN LEFT TO JOIN DR. DENNIS MADIDE STREET PROCEEI THE ROAD TURN RIGHT TO JON F.T MDLALOSE STREET LOADING AND OFF USING THE SAME ROUTE.	DABUL/ DING TO	AMANZI SCHOOL TURN RIGHT TO JOIN KING SHAKA STREET TO EMTHONJANENI STREET LOADING AND OFF LOADING ALONG
12.5	KZPRERC2797226 - ULUNDI TO MASHONA (LOCAL) FROM ULUNDI PLAZA TAXI RANK TURN RIGHT TO JOIN PRINCESS MAGOGO LOADING ALONG THE ROAD, PASS MAHLABATHINI PRIMARY SCHOOL TURN PROCEED TO ST. FRANCIS HOSPITAL AND TURN BACK TO ULUNDI PLAZA T.	RIGHT	TO JOIN P702 LOADING AND OFF LOADING ALONG THE ROAD
12.6	KZPRERC2797275 - ULUNDI TO NKONJENI (LOCAL) FROM ULUNDI PLAZA TAXI RANK TURN RIGHT TO JOIN PRINCESS MAGOGO JOIN P244/MAYIWANE-MASHONA JUNCTION TURN RIGHT WITH D1721 TO NK PROCEED TO KWAPHINDANGENE RESERVE LOADING AND OFF LOADING AI LOADING ALONG THE ROAD, PROCEED WITH D1717 TO VEZUNYAWO AND RANK USING THE SAME ROUTE.	CONJENI LONG TH	HOSPITAL LOADING AND OFF LOADING ALONG THE ROAD HE ROAD, PROCEED TO KWANGILAZI STORE LOADING AND OFF
12.7	KZPRERC2797324 - ULUNDI TO NHLAZATSHE (LOCAL) FROM ULUNDI PLAZA TAXI RANK TURN RIGHT TO JOIN PRINCESS MAGOGO LEFT WITH P244 PROCEED TO MHLAHLANE RESERVE LOADING AND OFF LO NHLAZATSHE RESERVE LOADING AND OFF LOADING ALONG THE ROAD AN	DADING	ALONG THE ROAD, PASS THWASANE HIGH SCHOOL PROCEED TO
12.8	KZPRERC2797373 - ULUNDI TO XOLO \ LOMO (LOCAL) FROM ULUNDI PLAZA TAXI RANK TURN RIGHT TO JOIN PRINCESS MAGOGO RIGHT TO JOIN P702 PROCEED AND PASS MASHONA, PASS ST FRANSIS, PA ROAD AND PROCEED TO XOLO LOADING AND OFF LOADING ALONG THE RI ALONG THE ROAD AND TURN LEFT TO XASANA RESERVE LOADING AND OF LOMO RESERVE LOADING AND OFF LOADING ALONG THE ROAD, PROCEED PROCEED WITH P702 AND PASS LOMO CLINIC LOADING AND OFF LOADING WITHP702 LOADING AND OFF LOADING ALONG THE ROAD AND TURN BACK	SS KWA OAD PR F LOADI TO ISIP ALONG	NUTHELA RESERVE, LOADING AND OFF LOADING ALONG THE OCEED TO ISPHIVA RESERVELOMO LOADING AND OFF LOADING NG ALONG THE ROAD.AND TURN BACK TO P702 PROCEED TO HIVA RESERVE LOADING AND OFF LOADING ALONG THE ROAD THE ROAD AND PASS MTHUNZIWOXOLO SCHOOL PROCEED
12.9	KZPRERC2797422 - ULUNDI TO NTANDAKUWELA (LOCAL). FROM ULUNDI PLAZA TAXI RANK TURN RIGHT TO JOIN PRINCESS MAGOGO RIGHT TO JOIN P702 AND PROCEED TO NTANDAKUWELA RESERVE LOADIN RESERVE LOADING AND OFF LOADING ALONG THE ROAD, PROCEED TO SA ALONG THE ROAD AND TURN BACK TO ULUNDI –PLAZA TAXI RANK USING T	g and c Ngoyai	OFF LOADING ALONG THE ROAD, PROCEED TO MANEKWANE NE RESERVE LOADING AND OFF LOADING AND OFF LOADING
12.10	KZPRERC2797471 - ULUNDI TO WELA (LOCAL) FROM ULUNDI-PLAZA TAXI RANK TURN RIGHT TO JOIN PRINCESS MAGOOG WITH P702 AND TURN RIGHT TO WELLA RESERVE LOADING AND OFF LOADIN WITH SAME ROUTE TO ULUNDI-PLAZA TAXI RANK.		
12.11	KZPRERC2797520 - ULUNDI TO ZONDELA (LOCAL) FROM ULUNDI – PLAZA TAXI RANK TURN LEFT TO JOIN PRINCESS MAGOGO JOIN KING MPANDE STREET, PASS KING MAGEBA PUBLIC SCHOOL AND BAG		
12.12	KZPRERC2797569 - ULUNDI TO THOKOZA (LOCAL) FROM ULUNDI – PLAZA TAXI RANK TURN RIGHT TO JOIN PRINCESS MAGOG KING CETSHWAYO HIGHWAYP700 TURN RIGHT TOWARDS THENGISANGAY LOADING ALONG THE ROAD PROCEED TO THOKOZA RESERVE AND RETUR	E PRIMA	RY SCHOOL AND PASS THOKOZA STORE LOADING AND OFF
12.13	KZPRERC2797618 - ULUNDI TO EZIHLABENI (LOCAL) FROM ULUNDI-PLAZA TAXI RANK TURN RIGHT TO JOIN PRINCESS MAGOGO JOIN KING CETSHWAYO\P700 PASS ONDINI MUSEUM TURN LEFT TO NDAYIN ULUNDI PLAZA TAXI RANK WITH SAME ROUTE.		



LGKZNG33-2022-NOV

REGION: ALL

KZPRERC2797667 - ULUNDI TO NHLUNGWANE (LOCAL)
FROM ULUNDI - PLAZA TAXI RANK TURN RIGHT TO JOIN PRINCESS MAGOGO AND TURN LEFT TO JOIN KING CETSHWAYO HIGHWAY \P700 PASS
NQUNQE PRIMARY SCHOOL, PASS MLABA TRIBAL AUTHORITY SCHOOL, TURN LEFT TO NTILINGWE RESERVE LOADING AND OFF LOADING ALONG
THE ROAD AND TURN BACK TO P700 TURN LEFT TO KWATHUTHU, PROCEED TO NKONJANE LOADING AND OFF LOADING ALONG THE ROAD, AND
TURN BACK TO P700, TURN LEFT TO NTABANKULU RESERVE LOADING AND OFF LOADING ALONG THE ROAD. TURN BACK TO P700 PROCEED TO
DINDI RESERVE WITH P700 LOADING AND OFF LOADING ALONG THE ROAD ,TURN RIGHT WITH D1702 TO NJOMELWANE RESERVE LOADING AND OFF
LOADING ALONG THE ROAD AND TURN BACK TO P700 PROCEED AND PASS NHLUNGWANE HIGH SCHOOL TURN LEFT TO ZILULWANE RESERVE
LOADING ALONG THE ROAD AND BACK TO P700 PROCEED AND TURN RIGHT WITH D1733 TO NOULWANE RESERVE LOADING AND OFF
LOADING ALONG THE ROAD AND BACK TO P700 PROCEED AND TURN LEFT WITH HLUSHWANA PRIMARY SCHOOL TO BHEKIMBAZO RESERVE AND
BACK TO ULUNDI-PLAZA TAXI RANK USING THE SAME ROUTE. 12.14

12.15 KZPRERC2797716 - ULUNDI TO OKHUKHO (LOCAL)

BACK TO ULUNDI-PLAZA TAXI RANK USING THE SAME ROUTE

FROM ULUNDI PLAZA TAXI RANK TURN RIGHT TO JOIN PRINCESS MAGOGO STREET, AND TURN LEFT TO JOIN KING DINIZULU HIGHWAY AND TURN LEFT TO KING CETSHWAYO\P700 PASS MGABABA RESERVE LOADING AND OFF LOADING ALONG THE ROAD PROCEED TO OKHUKHO MINE AND TURN BACK TO ULUNDI PLAZA TAXI RANK USING THE SAME ROUTE.

12.16

KZPRERC2797765 - ULUNDI TO DUMANENI (LOCAL) FROM ULUNDI PLAZA TAXI RANK TURN RIGHT TO JOIN PRINCESS MAGOGO STREET AND TURN LEFT TO KING CETSHWAYO\P700 AND TURN RIGHT TO DUMANENI RESERVE LOADING AND OFF LOADING ALONG THE ROAD PASS TSHENILOLWAZI SCHOOL PROCEED TO DUMANENI AND PASS KWAMAYISE STORE AND PROCEED TO EKUJULENI SCHOOL AND TURN BACK TO ULUNDI-PLAZA TAXI RANK USING THE SAME ROUTE

12.17 KZPRERC2797814 - ULUNDI TO HLOPHEKHULU (LOCAL)

FROM ULUNDI-PLAZA TAXI RANK TURN RIGHT TO PRINCESS MAGOGO STREET AND TURN LEFT TO KING DINIZULU HIGHWAY AND TURN LEFT TO KING CETSHWAYO AND TURN LEFT WITH D1700 PROCEED TO HLOPHEKHULU TURN RIGHT TO D1715 PASS KWAGIJIMA STORE AND TURN BACK AND TURN BACK AND TURN BACK AT HLOPHEKHULU RESERVE AND TURN BACK TO ULUNDI-PLAZA TAXI RANK USING THE SAME ROUTE.

12.18

KZPRERC2797863 - ULUNDI TO KWACEZA (LOCAL)
FROM ULUNDI PLAZA TAXI RANK ASSOCIATION TURN RIGHT TO JOIN PRINCESS MAGOGO STREET AND TURN RIGHT TO JOIN KING DINUZULU
HIGHWAY PROCEED TO JOIN P522,PROCEED TO MADAKA RESERVE LOADING AND OFF LOADING ALONG THE ROAD, PROCEED TO NDINDE RESERVE
LOADING AND OFF LOADING ALONG THE ROAD, PROCEED TO MAME RESERVE, LOADING AND OFF LOADING ALONG THE ROAD PROCEED WITH
P52/R66 AND TURN LEFT WITH P487 TO KWACEZA PROCEED TO PHANGODE RESERVE LOADING AND OFF LOADIND ALONG THE ROAD, PROCEED
TO EZIMFABENI RESERVE LOADING AND OFF LOADING ALONG THE ROAD, PROCEED ROAD, PROCEED TO DAMBA RESERVE LOADING AND OFF LOADING ALONG THE ROAD, PROCEED TO MILONG A RESERVE LOADING AND OFF LOADING AND HOSPITAL AND TURN BACK TO CEZA HOSPITAL, PROCEED TO MPHONGOZINI SCHOOL LOADING AND OFF LOADING ALONG THE ROAD AND BACK TO ULUNDI PLAZA TAXI RANK USING THE SAME ROUTE.

12.19

KZPRERC2797912 - ULUNDI TO ISITETEMUN IDLEBE (LOCAL)
FROM ULUNDI-TAXI RANK AND TURN RIGHT TO JOIN PRINCESS MAGOGO STREET AND TURN RIGHT TO JOIN KING DINIZULU HIGHWAY AND TURN
LEFT TO JOIN P244 AND PROCEED PASS NKONJENI AREA, AND PROCEED TO MHLAHLANE RESERVE AND TURN RIGHT TO JOIN P704 PROCEED TO
KWAMAHLEZA RESERVE AND TURN RIGHT TO JOIN 2292, PROCEED TO GOQO RESERVE, PROCEED TO KWANGENETSHENI RESERVE AND TURN BACK
TO JOIN P704, PROCEED AND PASS IDLEBE STORE AND TURN RIGHT TO D1718, PASS IDLEBE SCHOOL AND TURN RIGHT WITH 2293 PROCEED TO
OGODWENI RESERVE PROCEED TO D1718 AND TURN RIGHT WITH P704 PASS MWELASE PRIMARY SCHOOL PROCEED TO MLOVU RESERVE AND
TURN BACK WITH P704 AND TURN RIGHT WITH D1719 TO ISITETEMU RESERVE LOADING AND OFF LOADING ALONG THE ROAD AND TURN BACK TO
ULUNDI -PLAZA TAXI RANK USING THE SAME ROUTE.

12.20 KZPRERC2797961 - ULUNDI TO OSUTHU (LOCAL)

TO FROM ULUNDI PLAZA TAXI RANK TURN RIGHT TO JOIN PRINCESS MAGOGO STREET AND TURN RIGHT TO JOIN KING DINIZULU HIGHWAY PROCEED TO P522 PASS NDINDE RESERVE PROCEED PASS KWAMAME TURN LEFT WITH D1820 TO OSUTU RESERVE LOADING AND OFF LOADING ALONG THE ROAD PROCEED PASS SONKESHANA PRIMARY SCHOOL LOADING AND OFF LOADING ALONG THE ROAD ,PROCEED AND PASS OSUTHU SCHOOL LOADING AND OFF LOADING ALONG THE ROAD PROCEED AND PASS QUEEN KAMSWELI SCHOOL LOADING AND OFF LOADING ALONG THE ROAD AND PROCEED TO OSUTHU TAXI RANK LOADING AND OFF LOADING ALONG THE ROAD AND TURN BACK TO ULUNDI PLAZA TAXI RANK USING THE SAME ROUTE

12.21

KZPRERC2798010 - ULUNDI TO ESIGODIPHOLA (LOCAL)
FROM ULUNDI PLAZA TAXI RANK AND TURN RIGHT TO JOIN PRINCESS MAGOGO STREET AND TURN LEFT TO JOIN KING DINIZULU HIGHWAY AND
TURN RIGHT TO JOIN R34 LOADING AND OFF LOADING ALONG THE ROAD PROCEED AND PASS MAKHOSINI RESERVE AND TURN RIGHT TO
LANDULWAZI PRIMARY SCHOOL AND PROCEED TO ESIGODIPHOLA RESERVE LOADING AND OFF LOADING ALONG THE ROAD, PROCEED AND PASS
LANDULWAZI PRIMARY SCHOOL LOADING AND OFF LOADING ALONG THE ROAD AND TURN BACK TO ULUNDI PLAZA TAXI RANK USING THE SAME ROUTE DETAILED

KZPRERC2798108 - ULUNDI TO BABANANGO (LOCAL DISTANCE)
FROM ULUNDI – PLAZA TAXI RANK AND TURN RIGHT TO JOIN PRINCESS MAGOGO STREET AND TURN LEFT TO JOIN KING DINIZULU HIGHWAY, AND
PROCEED TO ULUNDI 19 WITH R 66 TO JOIN R34 PASS EMAKHOSINI RESERVE AND TURN LEFT TO BABANANGO RESERVE WITH P432 LOADING AND
OFF LOADING ALONG THE ROAD PROCEED WITH P432 TO BABANAGO PASS KONINGSDAL FARM PROCEED AND CROSS MPEMBENI BRIDGE
PROCEED TO P250,LOADING AND OFF LOADING ALONG THE ROAD TURN RIGHT TO JOIN P48 PROCEED TO BABANANGO LOADING AND OFF LOADING ALONG THE ROAD,PASS BABANANGO VILLAGE PROCEED TO BABANANGO. TAXI RANK AND TURN BACK TO ULUNDI –PLAZA TAXI RANK USING THE

12.23

KZPRERC2798157 - ULUNDI VIA KWACEZA TO VRYHEID (LONG DISTANCE)
FROM ULUNDI-PLAZA TAXI RANK TURN RIGHT TO JOIN PRINCESS MAGOGO STREET AND TURN RIGHT TO JOIN KING DINIZULU HIGHWAY PROCEED
TO JOIN P522, PROCEED TO MADAKA RESERVE LOADING AND OFF LOADING ALONG THE ROAD, PROCEED TO NDINDE RESERVE LOADING AND OFF
LOADING ALONG THE ROAD, PROCEED TO MAME RESERVE, LOADING AND OFF LOADING ALONG THE ROAD PROCEED WITH P522\ R66 AND TURN
LEFT TO KWA-CEZA PROCEED TO PHANGODE RESERVE LOADING AND OFF LOADING ALONG THE ROAD, PROCEED TO DEJIMFABENI RESERVE,
LOADING AND OFF LOADING ALONG THE ROAD, PROCEED TO DLABANE RESERVE LOADING AND OFF LOADING ALONG THE ROAD,
PROCEED TO MWA-BRUSH RESERVE LOADING AND OFF LOADING ALONG THE ROAD,
PROCEED TO KWA-BRUSH RESERVE LOADING AND OFF LOADING ALONG THE ROAD,
PROCEED TO KWA-BRUSH RESERVE LOADING AND OFF LOADING ALONG THE ROAD,
PROCEED TO KWA-BRUSH RESERVE LOADING AND OFF LOADING ALONG THE ROAD,
PROCEED TO KWA-BRUSH RESERVE LOADING AND OFF LOADING ALONG THE ROAD,
PROCEED TO KWA-BRUSH RESERVE LOADING AND OFF LOADING ALONG THE ROAD,
PROCEED TO KWA-BRUSH RESERVE LOADING AND OFF LOADING ALONG THE ROAD,
PROCEED TO KWA-BRUSH RESERVE LOADING AND OFF LOADING ALONG THE ROAD,
PROCEED TO KWA-BRUSH RESERVE LOADING AND OFF LOADING ALONG THE ROAD,
PROCEED TO KWA-BRUSH RESERVE LOADING AND OFF LOADING ALONG THE ROAD,
PROCEED TO KWA-BRUSH RESERVE LOADING AND OFF LOADING ALONG THE ROAD,
PROCEED TO KWA-BRUSH RESERVE LOADING AND OFF LOADING ALONG THE ROAD,
PROCEED TO KWA-BRUSH RESERVE LOADING AND OFF LOADING ALONG THE ROAD,
PROCEED TO VERN BRUSH RESERVE LOADING AND OFF LOA VRYHEID TAXI RANK OFF LOADING AND TURN BACK TO KWADUVELA USING THE SAME ROUTE.

KZPRERC2798255 - ULUNDI TO DUMANENI (LOCAL) FROM ULUNDI PLAZA TAX RANK TURN RIGHT TO JOIN PRINCESS MAGOGO STREET AND TURN LEFT TO JOIN KING DINUZULU AND TURN LEFT TO JOIN KING CETSHWAYO P700 PASS ONDINI MUSEUM PROCEED TO DUMANENI RESERVE LOADING AND OFFLOADING AND BACK THROUGH THE SAME

12.25

KZPRERC2798304 - ULUNDI TO DUNDEE (LONG DISTANCE) FROM ULUNDI TAXI RANK TURN RIGHT TO JOIN PRINCESS MAGOGO AND TURN LEFT TO JOIN KING DINIZULU HIGHWAY JOIN R66, PROCEED TO ULUNDI 19 AND TURN RIGHT TO JOIN R34 PROCEED AND TURN LEFT TO JOIN R33, TURN LEFT AND PROCEED WITH R33 TO DUNDEE AND TURN RIGHT TAXI RANK. OFFLOAD AND LOAD PASSENGERS BACK TO ULUNDI USING THE SAME ROUTE.

12.26

KZPRERC2798353 - ULUNDI TO NEWCASTLE (LONG DISTANCE)
FROM ULUNDI PLAZA TAXI RANK TURN RIGHT TO JOIN PRINCESS MAGOGO TURN LEFT TO JOIN KING DINUZULU HIGHWAY JOIN R66 TURN RIGHT TO
JOIN R34 PROCEED AND TURN LEFT TO JOIN R33 AND TURN LEFT PROCEED AND TURN RIGHT AT BLOOD RIVER INTERSECTION, PROCEED TURN
LEFT TO JOIN P483 TURN LEFT TO JOIN R11 TURN RIGHT TO JOIN ALLEN STREET JOIN MURCHISON STREET AND TURN TO NEWCASTLE TAXI RANK
USING VOORTREKKER STREET DROP PASSENGERS, PICK UP PASSENGERS AND RETURN TO ULUNDI USING THE SAME ROUTE.



LGKZNG33-2022-NOV

REGION: ALL

12.27 KZPRERC2798402 - ULUNDI TO LADYSMITH (LONG DISTANCE)
FROM ULUNDI TAXI RANK TURN RIGHT TO JOIN PRINCESS MAGOGO STREET, TURN LEFT TO JOIN KING DINUZULU HIGHWAY, PROCEED TO ULUNDI
19 TURN RIGHT TO JOIN R34, PROCEED TO R33, PROCEED TO DUNDEE PROCEED TO R602, PROCEED TO N11 BECOMING NEWCASTLE ROAD,
PROCEED TO LADYSMITH TAXI RANK ON QUEEN STREET OFF LOADING AND LOADING AND BACK TO ULUNDI USING THE SAME ROUTE.

12.28 KZPRERC2798059 - ULUNDI TO DENNY DALTON (LOCAL)
FROM ULUNDI PLAZA TAXI RANK AND TURN RIGHT TO JOIN PRINCESS MAGOGO STREET AND TURN LEFT TO JOIN KING DINIZULU HIGHWAY
PROCEED TO ULUNDI 19 WITH PS2 AND TURN RIGHT TO JOIN R34, PROCEED TO EMAKHOSINI RESERVE LOADING AND OFF LOADING ALONG THE
PROCEED AND CROSS MAPHOMA BRIDGE PASS MPOFAZANA CRÈCHE PROCEED TO P47 AND TURN RIGHT TO DENNY DALTON PASS MDUMEZWENI
STORE LOADING AND OFF LOADING ALONG THE ROAD PROCEED AND TURN RIGHT WITH PASS BUHLEBELANGA SCHOOL LOADING AND OFF
LOADING ALONG THE ROAD AND TURN LEFT PASS MPUNGAMHLOPHE POLICE STATION LOADING AND OFF LOADING ALONG THE ROAD PASS
PENTECOSTAL CHURCH LOADING AND OFF LOADING ALONG THE ROAD PROCEED WITH D 3142 LOADING AND OFF LOADING ALONG THE ROAD AND
TURN LEFT WITH D 3144 PROCEED TO EZIBOMVU RESERVE AND TURN BACK TO ULUNDI-PLAZA TAXI RANK USING THE SAME ROUTE.

12.29

KZPRERC2798206 - ULUNDI VIA KWADUVELA TO JOHANNESBURG (LONG DISTANCE)

FROM ULUNDI TAXI RANK TURN RIGHT TO JOIN PRINCESS MAGGOGO STREET AND TURN RIGHT TO JOIN KING DINIZULU HIGHWAY AND TURN LEFT TO JOIN P522 PROCEED TO MADAKA RESERVE, PROCEED TO MAME RESERVE, PROCEED WITH P522'R66 AND TURN LEFT TO P487 TO KWACEZA PROCEED TO PHANGODE RESERVE, PROCEED TO EXIMFABENI RESERVE, PROCEED TO DLABANE RESERVE PROCEED, TO DAMBA RESERVE PROCEED TO NHLONGA RESERVE, PROCEED TO KWABRUSH RESERVE, PROCEED TO TO KWADUVELA RESERVE PROCEED TO THULASIZWE'CEZA HOSPITAL, PROCEED TO MHONGOZINI SCHOOL PROCEED TO KWADUVELA LOADING PROCEED TO P487, TURN RIGHT TO JOIN R34, AND TURN RIGHT TOWARDS VRYHEID, AND TURN LEFT TO JOIN R33 TURN RIGHT PROCEED TO JOIN N11 PROCEED TO VOLKRUST PROCEED TO R34, PROCEED TO N3, PROCEED TO M2 PROCEED TO JOIN R35 KSTREET PROCEED TO PARK CITY RANK, LOADING AND OFF LOADING ALONG THE ROAD AND TURN BACK TO ULUNDI USING THE SAME ROUTE.



LGKZNG33-2022-NOV

	A !! !! AL I ADDOL10000		6 II N I I I OVENDOO ***********************************
1)	Application Number: APP0143030	2)	Gazette Number: LGKZNG33-2022-NOV
3)	Applicant: SS MPUNGOSE ID NO. 7309280510080 Association: MAHLABATHINI-ULUNDI TRANS. ASSOCIATION	4)	Applicant Address: P.O BOX 662 ULUNDI 2951
5)	Existing Licence Holder: NOT APPLICABLE ID NO. NOT APPLICABLE	6)	Existing Licence Holder Address: NOT APPLICABLE
7)	Type of application: ADD AUTHORISATIONS/ROUTES	8)	Operating Licence Number: LGKZN0803001303
9)	Vehicle Type: MINIBUS	10)	1 X 15 (SEATED) + 0 (STANDING)
11)	Region: ZULULAND		
12.1	KZPRERC2797030 - ULUNDI TO MABEDLANA (LOCAL) FROM ULUNDI PLAZA TAXI RANK TURN RIGHT TO JOIN PRINCESS MAGOGO GUMEDE STREET WHICH BECOMES UMKHULUTSHANE STREET AND TURN ' LOADING AND OFFLOADING ALONG THE ROAD, TURN RIGHT ON THE RESEI OFFLOADING ALONG THE ROAD AND TURN BACK TO ULUNDI PLAZA TAXI R.	TO JOIN RVOIR T	P734 ROAD TO NDLOVANE HIGH SCHOOL ROAD.GO STRAIGHT, ANKS TOWARDS MHLAHLANE RESERVE LOADING AND
12.2	KZPRERC2797079 - ULUNDI TO MKHAZANA (LOCAL) FROM ULUNDI PLAZA TAXI RANK TURN RIGHT TO JOIN PRINCESS MAGOGO LOADING ALONG THE ROAD STRAIGHT AND PASS MAQHINGA HIGH SCHOO BACK TOWARDS WHITE UMFOLOZI BRIDGE TOWARDS KWAMJIBHA RESERV ROUTE.	L TURN I	RIGHT TOWARDS GODLUMKHONTO PRIMARY SCHOOL AND TURN
12.3	KZPRERC2797128 - ULUNDI TO UNIT A (LOCAL) FROM ULUNDI PLAZA TAXI RANK TURN RIGHT TO JOIN PRINCESS MAGOGO MNYAMANA ROAD TURN LEFT TO JOIN MFOLOZI STREET AND TURN BACK T		
12.4	KZPRERC2797177 - ULUNDI TO UNIT C & D (LOCAL) FROM ULUNDI PLAZA TAXI RANK TURN RIGHT TO JOIN PRINCESS MAGOGO PASS UNIT C LOADING AND OFF LOADING ALONG THE ROAD PASS, PRINCE SECTION D AND TURN LEFT TO JOIN DR. DENNIS MADIDE STREET PROCEEI THE ROAD TURN RIGHT TO JON F.T MDLALOSE STREET LOADING AND OFF USING THE SAME ROUTE.	DABULA	AMANZI SCHOOL TURN RIGHT TO JOIN KING SHAKA STREET TO EMTHONJANENI STREET LOADING AND OFF LOADING ALONG
12.5	KZPRERC2797226 - ULUNDI TO MASHONA (LOCAL) FROM ULUNDI PLAZA TAXI RANK TURN RIGHT TO JOIN PRINCESS MAGOGO LOADING ALONG THE ROAD, PASS MAHLABATHINI PRIMARY SCHOOL TURN PROCEED TO ST. FRANCIS HOSPITAL AND TURN BACK TO ULUNDI PLAZA T.	RIGHT	TO JOIN P702 LOADING AND OFF LOADING ALONG THE ROAD
12.6	KZPRERC2797275 - ULUNDI TO NKONJENI (LOCAL) FROM ULUNDI PLAZA TAXI RANK TURN RIGHT TO JOIN PRINCESS MAGOGO JOIN P244MAYIWANE-MASHONA JUNCTION TURN RIGHT WITH D1721 TO NK PROCEED TO KWAPHINDANGENE RESERVE LOADING AND OFF LOADING AI LOADING ALONG THE ROAD, PROCEED WITH D1717 TO VEZUNYAWO AND RANK USING THE SAME ROUTE.	CONJENI LONG TH	HOSPITAL LOADING AND OFF LOADING ALONG THE ROAD HE ROAD, PROCEED TO KWANGILAZI STORE LOADING AND OFF
12.7	KZPRERC2797324 - ULUNDI TO NHLAZATSHE (LOCAL) FROM ULUNDI PLAZA TAXI RANK TURN RIGHT TO JOIN PRINCESS MAGOGO LEFT WITH P244 PROCEED TO MHLAHLANE RESERVE LOADING AND OFF LO NHLAZATSHE RESERVE LOADING AND OFF LOADING ALONG THE ROAD AN	DADING	ALONG THE ROAD, PASS THWASANE HIGH SCHOOL PROCEED TO
12.8	KZPRERC2797373 - ULUNDI TO XOLO \ LOMO (LOCAL) FROM ULUNDI PLAZA TAXI RANK TURN RIGHT TO JOIN PRINCESS MAGOGO RIGHT TO JOIN P702 PROCEED AND PASS MASHONA, PASS ST FRANSIS, PA ROAD AND PROCEED TO XOLO LOADING AND OFF LOADING ALONG THE RI ALONG THE ROAD AND TURN LEFT TO XASANA RESERVE LOADING AND OF LOMO RESERVE LOADING AND OFF LOADING ALONG THE ROAD, PROCEED PROCEED WITH P702 AND PASS LOMO CLINIC LOADING AND OFF LOADING WITHP702 LOADING AND OFF LOADING ALONG THE ROAD AND TURN BACK	ASS KWA OAD PR F LOADI TO ISIP ALONG	IVUTHELA RESERVE, LOADING AND OFF LOADING ALONG THE OCEED TO ISPHIVA RESERVELOMO LOADING AND OFF LOADING NG ALONG THE ROAD.AND TURN BACK TO P702 PROCEED TO HIVA RESERVE LOADING AND OFF LOADING ALONG THE ROAD THE ROAD AND PASS MTHUNZIWOXOLO SCHOOL PROCEED
12.9	KZPRERC2797422 - ULUNDI TO NTANDAKUWELA (LOCAL). FROM ULUNDI PLAZA TAXI RANK TURN RIGHT TO JOIN PRINCESS MAGOGO RIGHT TO JOIN P702 AND PROCEED TO NTANDAKUWELA RESERVE LOADIN RESERVE LOADING AND OFF LOADING ALONG THE ROAD, PROCEED TO SA ALONG THE ROAD AND TURN BACK TO ULUNDI –PLAZA TAXI RANK USING T	G AND C	OFF LOADING ALONG THE ROAD, PROCEED TO MANEKWANE NE RESERVE LOADING AND OFF LOADING AND OFF LOADING
12.10	KZPRERC2797471 - ULUNDI TO WELA (LOCAL) FROM ULUNDI-PLAZA TAXI RANK TURN RIGHT TO JOIN PRINCESS MAGOOG WITH P702 AND TURN RIGHT TO WELA RESERVE LOADING AND OFF LOADIN WITH SAME ROUTE TO ULUNDI-PLAZA TAXI RANK.		
12.11	KZPRERC2797520 - ULUNDI TO ZONDELA (LOCAL) FROM ULUNDI – PLAZA TAXI RANK TURN LEFT TO JOIN PRINCESS MAGOGC JOIN KING MPANDE STREET, PASS KING MAGEBA PUBLIC SCHOOL AND BAG		
12.12	KZPRERC2797569 - ULUNDI TO THOKOZA (LOCAL) FROM ULUNDI – PLAZA TAXI RANK TURN RIGHT TO JOIN PRINCESS MAGOG KING CETSHWAYO HIGHWAYP700 TURN RIGHT TOWARDS THENGISANGAY LOADING ALONG THE ROAD PROCEED TO THOKOZA RESERVE AND RETUR	E PRIMA	RY SCHOOL AND PASS THOKOZA STORE LOADING AND OFF
12.13	KZPRERC2797618 - ULUNDI TO EZIHLABENI (LOCAL) FROM ULUNDI-PLAZA TAXI RANK TURN RIGHT TO JOIN PRINCESS MAGOGO JOIN KING CETSHWAYO\P700 PASS ONDINI MUSEUM TURN LEFT TO NDAYIN ULUNDI PLAZA TAXI RANK WITH SAME ROUTE.		



LGKZNG33-2022-NOV

REGION: ALL

KZPRERC2797667 - ULUNDI TO NHLUNGWANE (LOCAL)
FROM ULUNDI - PLAZA TAXI RANK TURN RIGHT TO JOIN PRINCESS MAGOGO AND TURN LEFT TO JOIN KING CETSHWAYO HIGHWAY \P700 PASS
NQUNQE PRIMARY SCHOOL, PASS MLABA TRIBAL AUTHORITY SCHOOL, TURN LEFT TO NTILINGWE RESERVE LOADING AND OFF LOADING ALONG
THE ROAD AND TURN BACK TO P700 TURN LEFT TO KWATHUTHU, PROCEED TO NKONJANE LOADING AND OFF LOADING ALONG THE ROAD, AND
TURN BACK TO P700, TURN LEFT TO NTABANKULU RESERVE LOADING AND OFF LOADING ALONG THE ROAD. TURN BACK TO P700 PROCEED TO
DINDI RESERVE WITH P700 LOADING AND OFF LOADING ALONG THE ROAD ,TURN RIGHT WITH D1702 TO NJOMELWANE RESERVE LOADING AND OFF
LOADING ALONG THE ROAD AND TURN BACK TO P700 PROCEED AND PASS NHLUNGWANE HIGH SCHOOL TURN LEFT TO ZILULWANE RESERVE
LOADING ALONG THE ROAD AND BACK TO P700 PROCEED AND TURN RIGHT WITH D1733 TO NOULWANE RESERVE LOADING AND OFF
LOADING ALONG THE ROAD AND BACK TO P700 PROCEED AND TURN LEFT WITH HLUSHWANA PRIMARY SCHOOL TO BHEKIMBAZO RESERVE AND
BACK TO ULUNDI-PLAZA TAXI RANK USING THE SAME ROUTE. 12.14

12.15 KZPRERC2797716 - ULUNDI TO OKHUKHO (LOCAL)

BACK TO ULUNDI-PLAZA TAXI RANK USING THE SAME ROUTE

FROM ULUNDI PLAZA TAXI RANK TURN RIGHT TO JOIN PRINCESS MAGOGO STREET, AND TURN LEFT TO JOIN KING DINIZULU HIGHWAY AND TURN LEFT TO KING CETSHWAYO\P700 PASS MGABABA RESERVE LOADING AND OFF LOADING ALONG THE ROAD PROCEED TO OKHUKHO MINE AND TURN BACK TO ULUNDI PLAZA TAXI RANK USING THE SAME ROUTE.

12.16

KZPRERC2797765 - ULUNDI TO DUMANENI (LOCAL) FROM ULUNDI PLAZA TAXI RANK TURN RIGHT TO JOIN PRINCESS MAGOGO STREET AND TURN LEFT TO KING CETSHWAYO\P700 AND TURN RIGHT TO DUMANENI RESERVE LOADING AND OFF LOADING ALONG THE ROAD PASS TSHENILOLWAZI SCHOOL PROCEED TO DUMANENI AND PASS KWAMAYISE STORE AND PROCEED TO EKUJULENI SCHOOL AND TURN BACK TO ULUNDI-PLAZA TAXI RANK USING THE SAME ROUTE

KZPRERC2797814 - ULUNDI TO HLOPHEKHULU (LOCAL) 12.17

FROM ULUNDI-PLAZA TAXI RANK TURN RIGHT TO PRINCESS MAGOGO STREET AND TURN LEFT TO KING DINIZULU HIGHWAY AND TURN LEFT TO KING CETSHWAYO AND TURN LEFT WITH D1700 PROCEED TO HLOPHEKHULU TURN RIGHT TO D1715 PASS KWAGIJIMA STORE AND TURN BACK AND TURN BACK AND TURN BACK AT HLOPHEKHULU RESERVE AND TURN BACK TO ULUNDI-PLAZA TAXI RANK USING THE SAME ROUTE.

12.18

KZPRERC2797863 - ULUNDI TO KWACEZA (LOCAL)
FROM ULUNDI PLAZA TAXI RANK ASSOCIATION TURN RIGHT TO JOIN PRINCESS MAGOGO STREET AND TURN RIGHT TO JOIN KING DINUZULU
HIGHWAY PROCEED TO JOIN P522,PROCEED TO MADAKA RESERVE LOADING AND OFF LOADING ALONG THE ROAD, PROCEED TO NDINDE RESERVE
LOADING AND OFF LOADING ALONG THE ROAD, PROCEED TO MAME RESERVE, LOADING AND OFF LOADING ALONG THE ROAD PROCEED WITH
P52/R66 AND TURN LEFT WITH P487 TO KWACEZA PROCEED TO PHANGODE RESERVE LOADING AND OFF LOADIND ALONG THE ROAD, PROCEED
TO EZIMFABENI RESERVE LOADING AND OFF LOADING ALONG THE ROAD, PROCEED ROAD, PROCEED TO DAMBA RESERVE LOADING AND OFF LOADING ALONG THE ROAD, PROCEED TO MILONGA RESERVE LOADING AND OFF LOADING AND HOSPITAL AND TURN BACK TO CEZA HOSPITAL, PROCEED TO MPHONGOZINI SCHOOL LOADING AND OFF LOADING ALONG THE ROAD AND BACK TO ULUNDI PLAZA TAXI RANK USING THE SAME ROUTE.

12.19

KZPRERC2797912 - ULUNDI TO ISITETEMUN IDLEBE (LOCAL)
FROM ULUNDI-TAXI RANK AND TURN RIGHT TO JOIN PRINCESS MAGOGO STREET AND TURN RIGHT TO JOIN KING DINIZULU HIGHWAY AND TURN
LEFT TO JOIN P244 AND PROCEED PASS NKONJENI AREA, AND PROCEED TO MHLAHLANE RESERVE AND TURN RIGHT TO JOIN P704 PROCEED TO
KWAMAHLEZA RESERVE AND TURN RIGHT TO JOIN 2292, PROCEED TO GOQO RESERVE, PROCEED TO KWANGENETSHENI RESERVE AND TURN BACK
TO JOIN P704, PROCEED AND PASS IDLEBE STORE AND TURN RIGHT TO D1718, PASS IDLEBE SCHOOL AND TURN RIGHT WITH 2293 PROCEED TO
OGODWENI RESERVE PROCEED TO D1718 AND TURN RIGHT WITH P704 PASS MWELASE PRIMARY SCHOOL PROCEED TO MLOVU RESERVE AND
TURN BACK WITH P704 AND TURN RIGHT WITH D1719 TO ISITETEMU RESERVE LOADING AND OFF LOADING ALONG THE ROAD AND TURN BACK TO
ULUNDI -PLAZA TAXI RANK USING THE SAME ROUTE.

12.20 KZPRERC2797961 - ULUNDI TO OSUTHU (LOCAL)

TO FROM ULUNDI PLAZA TAXI RANK TURN RIGHT TO JOIN PRINCESS MAGOGO STREET AND TURN RIGHT TO JOIN KING DINIZULU HIGHWAY PROCEED TO P522 PASS NDINDE RESERVE PROCEED PASS KWAMAME TURN LEFT WITH D1820 TO OSUTU RESERVE LOADING AND OFF LOADING ALONG THE ROAD PROCEED PASS SONKESHANA PRIMARY SCHOOL LOADING AND OFF LOADING ALONG THE ROAD ,PROCEED AND PASS OSUTHU SCHOOL LOADING AND OFF LOADING ALONG THE ROAD PROCEED AND PASS QUEEN KAMSWELI SCHOOL LOADING AND OFF LOADING ALONG THE ROAD AND PROCEED TO OSUTHU TAXI RANK LOADING AND OFF LOADING ALONG THE ROAD AND TURN BACK TO ULUNDI PLAZA TAXI RANK USING THE SAME ROUTE

12.21

KZPRERC2798010 - ULUNDI TO ESIGODIPHOLA (LOCAL)
FROM ULUNDI PLAZA TAXI RANK AND TURN RIGHT TO JOIN PRINCESS MAGOGO STREET AND TURN LEFT TO JOIN KING DINIZULU HIGHWAY AND
TURN RIGHT TO JOIN R34 LOADING AND OFF LOADING ALONG THE ROAD PROCEED AND PASS MAKHOSINI RESERVE AND TURN RIGHT TO
LANDULWAZI PRIMARY SCHOOL AND PROCEED TO ESIGODIPHOLA RESERVE LOADING AND OFF LOADING ALONG THE ROAD, PROCEED AND PASS
LANDULWAZI PRIMARY SCHOOL LOADING AND OFF LOADING ALONG THE ROAD AND TURN BACK TO ULUNDI PLAZA TAXI RANK USING THE SAME ROUTE DETAILED

KZPRERC2798059 - ULUNDI TO DENNY DALTON (LOCAL) FROM ULUNDI PLAZA TAXI RANK AND TURN RIGHT TO JOIN PRINCESS MAGOGO STREET AND TURN LEFT TO JOIN KING DINIZULU HIGHWAY PROCEED TO ULUNDI 19 WITH P52 AND TURN HIGHT TO JOIN PHINCESS MAGGIGS STREET AND TURN LEFT TO JOIN KING DINIZULU HIGHWAY
PROCEED TO ULUNDI 19 WITH P52 AND TURN RIGHT TO JOIN R34, PROCEED TO EMAKHOSINI RESERVE LOADING AND OFF LOADING ALLONG THE
PROCEED AND CROSS MAPHOMA BRIDGE PASS MPOFAZANA CRÈCHE PROCEED TO P47 AND TURN RIGHT TO DENNY DALTON PASS MDUMEZWENI
STORE LOADING AND OFF LOADING ALONG THE ROAD PROCEED AND TURN RIGHT WITH PASS BUHLEBELANGA SCHOOL LOADING AND OFF
LOADING ALONG THE ROAD AND TURN LEFT PASS MPUNGAMHLOPHE POLICE STATION LOADING AND OFF LOADING ALONG THE ROAD PASS
PENTECOSTAL CHURCH LOADING AND OFF LOADING ALONG THE ROAD PROCEED WITH D 3142 LOADING AND OFF LOADING ALONG THE ROAD AND TURN LEFT WITH D 3144 PROCEED TO EZIBOMVU RESERVE AND TURN BACK TO ULUNDI-PLAZA TAXI RANK USING THE SAME ROUTE

12.23

KZPRERC2798108 - ULUNDI TO BABANANGO (LOCAL DISTANCE)
FROM ULUNDI – PLAZA TAXI RANK AND TURN RIGHT TO JOIN PRINCESS MAGOGO STREET AND TURN LEFT TO JOIN KING DINIZULU HIGHWAY, AND
PROCEED TO ULUNDI 19 WITH R 66 TO JOIN R34 PASS EMAKHOSINI RESERVE AND TURN LEFT TO BABANANGO RESERVE WITH P432 LOADING AND
OFF LOADING ALONG THE ROAD PROCEED WITH P432 TO BABANAGO PASS KONINGSDAL FARM PROCEED AND CROSS MPEMBENI BRIDGE
PROCEED TO P250,LOADING AND OFF LOADING ALONG THE ROAD TURN RIGHT TO JOIN P48 PROCEED TO BABANANGO LOADING AND OFF LOADING ALONG THE ROAD, PASS BABANANGO VILLAGE PROCEED TO BABANANGO TAXI RANK AND TURN BACK TO ULUNDI -PLAZA TAXI RANK USING THE

KZPRERC2798157 - ULUNDI VIA KWACEZA TO VRYHEID (LONG DISTANCE) 12.24

FROM ULUNDI-PLAZA TAXI RANK TURN RIGHT TO JOIN PRINCESS MAGOGO STREET AND TURN RIGHT TO JOIN KING DINIZULU HIGHWAY PROCEED TO JOIN P522, PROCEED TO MADAKA RESERVE LOADING AND OFF LOADING ALONG THE ROAD, PROCEED TO NDINDE RESERVE LOADING AND OFF LOADING ALONG THE ROAD, PROCEED TO MAME RESERVE, LOADING AND OFF LOADING ALONG THE ROAD PROCEED WITH P522\ R66 AND TURN LOADING ALONG THE HOAD, PROCEED TO MAME RESERVE, LOADING AND OFF LOADING ALONG THE HOAD PROCEED WITH PS221 466 AND TURN LEFT TO KWA-CEZA PROCEED TO PHANGODE RESERVE, LOADING AND OFF LOADING ALONG THE ROAD, PROCEED TO EZIMFABENI RESERVE, LOADING AND OFF LOADING ALONG THE ROAD, PROCEED TO DAMBA RESERVE LOADING ALONG THE ROAD, PROCEED TO DAMBA RESERVE LOADING AND OFF LOADING ALONG THE ROAD, PROCEED TO NHLONGA RESERVE LOADING AND OFF LOADING ALONG THE ROAD, PROCEED TO KWA-BRUSH RESERVE LOADING AND OFF LOADING AND TURN BACK TO KWADUVELA USING THE SAME ROUTE.

12.25



REGION: ALL

12.26 KZPRERC2798304 - ULUNDI TO DUNDEE (LONG DISTANCE)
FROM ULUNDI TAXI RANK TURN RIGHT TO JOIN PRINCESS MAGOGO AND TURN LEFT TO JOIN KING DINIZULU HIGHWAY JOIN R66, PROCEED TO
ULUNDI19 AND TURN RIGHT TO JOIN R34 PROCEED AND TURN LEFT TO JOIN R33, TURN LEFT AND PROCEED WITH R33 TO DUNDEE AND TURN RIGHT
TAXI RANK. OFFLOAD AND LOAD PASSENGERS BACK TO ULUNDI USING THE SAME ROUTE.

12.27 KZPRERC2798353 - ULUNDI TO NEWCASTLE (LONG DISTANCE)
FROM ULUNDI PLAZA TAXI RANK TURN RIGHT TO JOIN PRINCESS MAGOGO TURN LEFT TO JOIN KING DINUZULU HIGHWAY JOIN R66 TURN RIGHT TO
JOIN R34 PROCEED AND TURN LEFT TO JOIN R3 33 AND TURN LEFT PROCEED AND TURN RIGHT AT BLOOD RIVER INTERSECTION, PROCEED TURN
LEFT TO JOIN P483 TURN LEFT TO JOIN N11 TURN RIGHT TO JOIN ALLEN STREET JOIN MURCHISON STREET AND TURN TO NEWCASTLE TAXI RANK
USING VOORTREKKER STREET DROP PASSENGERS, PICK UP PASSENGERS AND RETURN TO ULUNDI USING THE SAME ROUTE.

12.28 KZPRERC2798402 - ULUNDI TO LADYSMITH (LONG DISTANCE)
FROM ULUNDI TAXI RANK TURN RIGHT TO JOIN PRINCESS MAGOGO STREET, TURN LEFT TO JOIN KING DINUZULU HIGHWAY, PROCEED TO ULUNDI
19 TURN RIGHT TO JOIN R34, PROCEED TO R33, PROCEED TO DUNDEE PROCEED TO R602, PROCEED TO N11 BECOMING NEWCASTLE ROAD,
PROCEED TO LADYSMITH TAXI RANK ON QUEEN STREET OFF LOADING AND LOADING AND BACK TO ULUNDI USING THE SAME ROUTE.

12.29 KZPRERC2798206 - ULUNDI VIA KWADUVELA TO JOHANNESBURG (LONG DISTANCE)
FROM ULUNDI TAXI RANK TURN RIGHT TO JOHN PRINCESS MAGOGO STREET AND TURN RIGHT TO JOIN KING DINIZULU HIGHWAY AND TURN LEFT TO
JOIN P522 PROCEED TO MADAKA RESERVE, PROCEED TO MADAKA RESERVE, PROCEED TO MADAKA RESERVE PROCEED TO MADAKA RESERVE, PROCEED TO MADAKA RESERVE, PROCEED TO MADAKA RESERVE PROCEED TO NHLONGA RESERVE, PROCEED TO MADAKA RESERVE, PROCEED TO MADAKA RESERVE PROCEED TO NHLONGA RESERVE, PROCEED TO MADAKA RESERVE PROCEED TO MADAKA RESERVE PROCEED TO MADAKA RESERVE PROCEED TO MADAKA RESERVE
PROCEED TO THULASIZWE/CEZA HOSPITAL, PROCEED TO MADARDS VRYHEID, AND TURN LEFT TO JOIN RISSIKN STREET PROCEED TO PARK CITY RA



LGKZNG33-2022-NOV

1)	Application Number: APP0143033	2)	Gazette Number: LGKZNG33-2022-NOV
3)	Applicant: P MDLALOSE ID NO. 6407195298089 Association: MAHLABATHINI-ULUNDI TRANS. ASSOCIATION	4)	Applicant Address: P O BOX 508 MAHLABATHINI 3865
5)	Existing Licence Holder: NOT APPLICABLE ID NO. NOT APPLICABLE	6)	Existing Licence Holder Address: NOT APPLICABLE
7)	Type of application: ADD AUTHORISATIONS/ROUTES	8)	Operating Licence Number: LGKZN0803000572
9)	Vehicle Type: MINIBUS	10)	1 X 15 (SEATED) + 0 (STANDING)
11)	Region: ZULULAND		
12.1	KZPRERC2797030 - ULUNDI TO MABEDLANA (LOCAL) FROM ULUNDI PLAZA TAXI RANK TURN RIGHT TO JOIN PRINCESS MAGOGO GUMEDE STREET WHICH BECOMES UMKHULUTSHANE STREET AND TURN ' LOADING AND OFFLOADING ALONG THE ROAD, TURN RIGHT ON THE RESE OFFLOADING ALONG THE ROAD AND TURN BACK TO ULUNDI PLAZA TAXI R	TO JOIN RVOIR TA	P734 ROAD TO NDLOVANE HIGH SCHOOL ROAD.GO STRAIGHT, ANKS TOWARDS MHLAHLANE RESERVE LOADING AND
12.2	KZPRERC2797079 - ULUNDI TO MKHAZANA (LOCAL) FROM ULUNDI PLAZA TAXI RANK TURN RIGHT TO JOIN PRINCESS MAGGGO LOADING ALONG THE ROAD STRAIGHT AND PASS MAQHINGA HIGH SCHOOI BACK TOWARDS WHITE UMFOLOZI BRIDGE TOWARDS KWAMJIBHA RESERV ROUTE.	L TURN I	RIGHT TOWARDS GODLUMKHONTO PRIMARY SCHOOL AND TURN
12.3	KZPRERC2797128 - ULUNDI TO UNIT A (LOCAL) FROM ULUNDI PLAZA TAXI RANK TURN RIGHT TO JOIN PRINCESS MAGOGO MNYAMANA ROAD TURN LEFT TO JOIN MFOLOZI STREET AND TURN BACK T		
12.4	KZPRERC2797177 - ULUNDI TO UNIT C & D (LOCAL) FROM ULUNDI PLAZA TAXI RANK TURN RIGHT TO JOIN PRINCESS MAGOGO PASS UNIT C LOADING AND OFF LOADING ALONG THE ROAD PASS, PRINCE SECTION D AND TURN LEFT TO JOIN DR. DENNIS MADIDE STREET PROCEEI THE ROAD TURN RIGHT TO JON F.T MDLALOSE STREET LOADING AND OFF USING THE SAME ROUTE.	DABULA	AMANZI SCHOOL TURN RIGHT TO JOIN KING SHAKA STREET TO EMTHONJANENI STREET LOADING AND OFF LOADING ALONG
12.5	KZPRERC2797226 - ULUNDI TO MASHONA (LOCAL) FROM ULUNDI PLAZA TAXI RANK TURN RIGHT TO JOIN PRINCESS MAGOGO LOADING ALONG THE ROAD, PASS MAHLABATHINI PRIMARY SCHOOL TURN PROCEED TO ST. FRANCIS HOSPITAL AND TURN BACK TO ULUNDI PLAZA TA	RIGHT	TO JOIN P702 LOADING AND OFF LOADING ALONG THE ROAD
12.6	KZPRERC2797275 - ULUNDI TO NKONJENI (LOCAL) FROM ULUNDI PLAZA TAXI RANK TURN RIGHT TO JOIN PRINCESS MAGOGO JOIN P244MAYIWANE-MASHONA JUNCTION TURN RIGHT WITH D1721 TO NK PROCEED TO KWAPHINDANGENE RESERVE LOADING AND OFF LOADING AL LOADING ALONG THE ROAD, PROCEED WITH D1717 TO VEZUNYAWO AND RANK USING THE SAME ROUTE.	CONJENI LONG TH	HOSPITAL LOADING AND OFF LOADING ALONG THE ROAD HE ROAD, PROCEED TO KWANGILAZI STORE LOADING AND OFF
12.7	KZPRERC2797324 - ULUNDI TO NHLAZATSHE (LOCAL) FROM ULUNDI PLAZA TAXI RANK TURN RIGHT TO JOIN PRINCESS MAGOGO LEFT WITH P244 PROCEED TO MHLAHLANE RESERVE LOADING AND OFF LO NHLAZATSHE RESERVE LOADING AND OFF LOADING ALONG THE ROAD ANI	DADING A	ALONG THE ROAD, PASS THWASANE HIGH SCHOOL PROCEED TO
12.8	KZPRERC2797373 - ULUNDI TO XOLO \ LOMO (LOCAL) FROM ULUNDI PLAZA TAXI RANK TURN RIGHT TO JOIN PRINCESS MAGGGO RIGHT TO JOIN P702 PROCEED AND PASS MASHONA, PASS ST FRANSIS, PA ROAD AND PROCEED TO XOLO LOADING AND OFF LOADING ALONG THE RI ALONG THE ROAD AND TURN LEFT TO XASANA RESERVE LOADING AND OF LOMO RESERVE LOADING AND OFF LOADING ALONG THE ROAD, PROCEED PROCEED WITH P702 AND PASS LOMO CLINIC LOADING AND OFF LOADING WITHP702 LOADING AND OFF LOADING ALONG THE ROAD AND TURN BACK	SS KWA OAD PR F LOADI TO ISIPI ALONG	IVUTHELA RESERVE, LOADING AND OFF LOADING ALONG THE OCEED TO ISPHIVA RESERVELOMO LOADING AND OFF LOADING ING ALONG THE ROAD.AND TURN BACK TO P702 PROCEED TO HIVA RESERVE LOADING AND OFF LOADING ALONG THE ROAD THE ROAD AND PASS MTHUNZIWOXOLO SCHOOL PROCEED
12.9	KZPRERC2797422 - ULUNDI TO NTANDAKUWELA (LOCAL). FROM ULUNDI PLAZA TAXI RANK TURN RIGHT TO JOIN PRINCESS MAGOGO RIGHT TO JOIN P702 AND PROCEED TO NTANDAKUWELA RESERVE LOADIN RESERVE LOADING AND OFF LOADING ALONG THE ROAD, PROCEED TO SA ALONG THE ROAD AND TURN BACK TO ULUNDI –PLAZA TAXI RANK USING T	g and c Ngoyar	OFF LOADING ALONG THE ROAD, PROCEED TO MANEKWANE NE RESERVE LOADING AND OFF LOADING AND OFF LOADING
12.10	KZPRERC2797471 - ULUNDI TO WELA (LOCAL) FROM ULUNDI-PLAZA TAXI RANK TURN RIGHT TO JOIN PRINCESS MAGOOG WITH P702 AND TURN RIGHT TO WELA RESERVE LOADING AND OFF LOADIN WITH SAME ROUTE TO ULUNDI-PLAZA TAXI RANK.		
12.11	KZPRERC2797520 - ULUNDI TO ZONDELA (LOCAL) FROM ULUNDI – PLAZA TAXI RANK TURN LEFT TO JOIN PRINCESS MAGOGO JOIN KING MPANDE STREET, PASS KING MAGEBA PUBLIC SCHOOL AND BAC		
12.12	KZPRERC2797569 - ULUNDI TO THOKOZA (LOCAL) FROM ULUNDI – PLAZA TAXI RANK TURN RIGHT TO JOIN PRINCESS MAGOG KING CETSHWAYO HIGHWAYP700 TURN RIGHT TOWARDS THENGISANGAY LOADING ALONG THE ROAD PROCEED TO THOKOZA RESERVE AND RETUR	E PRIMA	RY SCHOOL AND PASS THOKOZA STORE LOADING AND OFF
12.13	KZPRERC2797618 - ULUNDI TO EZIHLABENI (LOCAL) FROM ULUNDI-PLAZA TAXI RANK TURN RIGHT TO JOIN PRINCESS MAGOGO JOIN KING CETSHWAYO\P700 PASS ONDINI MUSEUM TURN LEFT TO NDAYIN ULUNDI PLAZA TAXI RANK WITH SAME ROUTE.	STREET NI AND B	T AND TURN LEFT TO JOIN KING DINIZULU AND TURN LEFT TO ACK TO JOIN P700 TOWARDS EZIHLABENI RESERVE AND BACK TO



LGKZNG33-2022-NOV

REGION: ALL

KZPRERC2797667 - ULUNDI TO NHLUNGWANE (LOCAL)
FROM ULUNDI - PLAZA TAXI RANK TURN RIGHT TO JOIN PRINCESS MAGOGO AND TURN LEFT TO JOIN KING CETSHWAYO HIGHWAY \P700 PASS
NQUNQE PRIMARY SCHOOL, PASS MLABA TRIBAL AUTHORITY SCHOOL, TURN LEFT TO NTILINGWE RESERVE LOADING AND OFF LOADING ALONG
THE ROAD AND TURN BACK TO P700 TURN LEFT TO KWATHUTHU, PROCEED TO NKONJANE LOADING AND OFF LOADING ALONG THE ROAD, AND
TURN BACK TO P700, TURN LEFT TO NTABANKULU RESERVE LOADING AND OFF LOADING ALONG THE ROAD. TURN BACK TO P700 PROCEED TO
DINDI RESERVE WITH P700 LOADING AND OFF LOADING ALONG THE ROAD, TURN RIGHT WITH D1702 TO NJOMELWANE RESERVE LOADING AND OFF
LOADING ALONG THE ROAD AND TURN BACK TO P700 PROCEED AND PASS NHLUNGWANE HIGH SCHOOL TURN LEFT TO ZILULWANE RESERVE
LOADING ALONG THE ROAD AND BACK TO P700 PROCEED AND TURN RIGHT WITH D1733 TO NOULWANE RESERVE LOADING AND OFF
LOADING ALONG THE ROAD AND BACK TO P700 PROCEED AND TURN LEFT WITH HLUSHWANA PRIMARY SCHOOL TO BHEKIMBAZO RESERVE AND
BACK TO ULUNDI-PLAZA TAXI RANK USING THE SAME ROUTE. 12.14

BACK TO ULUNDI-PLAZA TAXI RANK USING THE SAME ROUTE

KZPRERC2797716 - ULUNDI TO OKHUKHO (LOCAL) FROM ULUNDI PLAZA TAXI RANK TURN RIGHT TO JOIN PRINCESS MAGOGO STREET, AND TURN LEFT TO JOIN KING DINIZULU HIGHWAY AND TURN LEFT TO KING CETSHWAYO\P700 PASS MGABABA RESERVE LOADING AND OFF LOADING ALONG THE ROAD PROCEED TO OKHUKHO MINE AND TURN BACK TO ULUNDI PLAZA TAXI RANK USING THE SAME ROUTE.

12.16

12.15

KZPRERC2797765 - ULUNDI TO DUMANENI (LOCAL) FROM ULUNDI PLAZA TAXI RANK TURN RIGHT TO JOIN PRINCESS MAGOGO STREET AND TURN LEFT TO KING CETSHWAYO\P700 AND TURN RIGHT TO DUMANENI RESERVE LOADING AND OFF LOADING ALONG THE ROAD PASS TSHENILOLWAZI SCHOOL PROCEED TO DUMANENI AND PASS KWAMAYISE STORE AND PROCEED TO EKUJULENI SCHOOL AND TURN BACK TO ULUNDI-PLAZA TAXI RANK USING THE SAME ROUTE

12.17 KZPRERC2797814 - ULUNDI TO HLOPHEKHULU (LOCAL)

FROM ULUNDI-PLAZA TAXI RANK TURN RIGHT TO PRINCESS MAGOGO STREET AND TURN LEFT TO KING DINIZULU HIGHWAY AND TURN LEFT TO KING CETSHWAYO AND TURN LEFT WITH D1700 PROCEED TO HLOPHEKHULU TURN RIGHT TO D1715 PASS KWAGIJIMA STORE AND TURN BACK AND TURN BACK AND TURN BACK AT HLOPHEKHULU RESERVE AND TURN BACK TO ULUNDI-PLAZA TAXI RANK USING THE SAME ROUTE.

12.18

KZPRERC2797863 - ULUNDI TO KWACEZA (LOCAL)
FROM ULUNDI PLAZA TAXI RANK ASSOCIATION TURN RIGHT TO JOIN PRINCESS MAGOGO STREET AND TURN RIGHT TO JOIN KING DINUZULU
HIGHWAY PROCEED TO JOIN P522,PROCEED TO MADAKA RESERVE LOADING AND OFF LOADING ALONG THE ROAD, PROCEED TO NDINDE RESERVE
LOADING AND OFF LOADING ALONG THE ROAD, PROCEED TO MAME RESERVE, LOADING AND OFF LOADING ALONG THE ROAD PROCEED WITH
P52/R66 AND TURN LEFT WITH P487 TO KWACEZA PROCEED TO PHANGODE RESERVE LOADING AND OFF LOADIND ALONG THE ROAD, PROCEED
TO EZIMFABENI RESERVE LOADING AND OFF LOADING ALONG THE ROAD, PROCEED ROAD, PROCEED TO DAMBA RESERVE LOADING AND OFF LOADING ALONG THE ROAD, PROCEED TO MILONGA RESERVE LOADING AND OFF LOADING AND HOSPITAL AND TURN BACK TO CEZA HOSPITAL, PROCEED TO MPHONGOZINI SCHOOL LOADING AND OFF LOADING ALONG THE ROAD AND BACK TO ULUNDI PLAZA TAXI RANK USING THE SAME ROUTE.

12.19

KZPRERC2797912 - ULUNDI TO ISITETEMUN IDLEBE (LOCAL)
FROM ULUNDI-TAXI RANK AND TURN RIGHT TO JOIN PRINCESS MAGOGO STREET AND TURN RIGHT TO JOIN KING DINIZULU HIGHWAY AND TURN
LEFT TO JOIN P244 AND PROCEED PASS NKONJENI AREA, AND PROCEED TO MHLAHLANE RESERVE AND TURN RIGHT TO JOIN P704 PROCEED TO
KWAMAHLEZA RESERVE AND TURN RIGHT TO JOIN 2292, PROCEED TO GOQO RESERVE, PROCEED TO KWANGENETSHENI RESERVE AND TURN BACK
TO JOIN P704, PROCEED AND PASS IDLEBE STORE AND TURN RIGHT TO D1718, PASS IDLEBE SCHOOL AND TURN RIGHT WITH 2293 PROCEED TO
OGODWENI RESERVE PROCEED TO D1718 AND TURN RIGHT WITH P704 PASS MWELASE PRIMARY SCHOOL PROCEED TO MLOVU RESERVE AND
TURN BACK WITH P704 AND TURN RIGHT WITH D1719 TO ISITETEMU RESERVE LOADING AND OFF LOADING ALONG THE ROAD AND TURN BACK TO
ULUNDI -PLAZA TAXI RANK USING THE SAME ROUTE.

12.20 KZPRERC2797961 - ULUNDI TO OSUTHU (LOCAL)

TO FROM ULUNDI PLAZA TAXI RANK TURN RIGHT TO JOIN PRINCESS MAGOGO STREET AND TURN RIGHT TO JOIN KING DINIZULU HIGHWAY PROCEED TO P522 PASS NDINDE RESERVE PROCEED PASS KWAMAME TURN LEFT WITH D1820 TO OSUTU RESERVE LOADING AND OFF LOADING ALONG THE ROAD PROCEED PASS SONKESHANA PRIMARY SCHOOL LOADING AND OFF LOADING ALONG THE ROAD ,PROCEED AND PASS OSUTHU SCHOOL LOADING AND OFF LOADING ALONG THE ROAD PROCEED AND PASS QUEEN KAMSWELI SCHOOL LOADING AND OFF LOADING ALONG THE ROAD AND PROCEED TO OSUTHU TAXI RANK LOADING AND OFF LOADING ALONG THE ROAD AND TURN BACK TO ULUNDI PLAZA TAXI RANK USING THE SAME ROUTE

12.21

KZPRERC2798010 - ULUNDI TO ESIGODIPHOLA (LOCAL)
FROM ULUNDI PLAZA TAXI RANK AND TURN RIGHT TO JOIN PRINCESS MAGOGO STREET AND TURN LEFT TO JOIN KING DINIZULU HIGHWAY AND
TURN RIGHT TO JOIN R34 LOADING AND OFF LOADING ALONG THE ROAD PROCEED AND PASS MAKHOSINI RESERVE AND TURN RIGHT TO
LANDULWAZI PRIMARY SCHOOL AND PROCEED TO ESIGODIPHOLA RESERVE LOADING AND OFF LOADING ALONG THE ROAD, PROCEED AND PASS
LANDULWAZI PRIMARY SCHOOL LOADING AND OFF LOADING ALONG THE ROAD AND TURN BACK TO ULUNDI PLAZA TAXI RANK USING THE SAME ROUTE DETAILED

KZPRERC2798059 - ULUNDI TO DENNY DALTON (LOCAL) FROM ULUNDI PLAZA TAXI RANK AND TURN RIGHT TO JOIN PRINCESS MAGOGO STREET AND TURN LEFT TO JOIN KING DINIZULU HIGHWAY PROCEED TO ULUNDI 19 WITH P52 AND TURN HIGHT TO JOIN PHINCESS MAGGIGS STREET AND TURN LEFT TO JOIN KING DINIZULU HIGHWAY
PROCEED TO ULUNDI 19 WITH P52 AND TURN RIGHT TO JOIN R34, PROCEED TO EMAKHOSINI RESERVE LOADING AND OFF LOADING ALLONG THE
PROCEED AND CROSS MAPHOMA BRIDGE PASS MPOFAZANA CRÈCHE PROCEED TO P47 AND TURN RIGHT TO DENNY DALTON PASS MDUMEZWENI
STORE LOADING AND OFF LOADING ALONG THE ROAD PROCEED AND TURN RIGHT WITH PASS BUHLEBELANGA SCHOOL LOADING AND OFF
LOADING ALONG THE ROAD AND TURN LEFT PASS MPUNGAMHLOPHE POLICE STATION LOADING AND OFF LOADING ALONG THE ROAD PASS
PENTECOSTAL CHURCH LOADING AND OFF LOADING ALONG THE ROAD PROCEED WITH D 3142 LOADING AND OFF LOADING ALONG THE ROAD AND TURN LEFT WITH D 3144 PROCEED TO EZIBOMVU RESERVE AND TURN BACK TO ULUNDI-PLAZA TAXI RANK USING THE SAME ROUTE

12.23

KZPRERC2798108 - ULUNDI TO BABANANGO (LOCAL DISTANCE)
FROM ULUNDI – PLAZA TAXI RANK AND TURN RIGHT TO JOIN PRINCESS MAGOGO STREET AND TURN LEFT TO JOIN KING DINIZULU HIGHWAY, AND
PROCEED TO ULUNDI 19 WITH R 66 TO JOIN R34 PASS EMAKHOSINI RESERVE AND TURN LEFT TO BABANANGO RESERVE WITH P432 LOADING AND
OFF LOADING ALONG THE ROAD PROCEED WITH P432 TO BABANAGO PASS KONINGSDAL FARM PROCEED AND CROSS MPEMBENI BRIDGE
PROCEED TO P250,LOADING AND OFF LOADING ALONG THE ROAD TURN RIGHT TO JOIN P48 PROCEED TO BABANANGO LOADING AND OFF LOADING ALONG THE ROAD, PASS BABANANGO VILLAGE PROCEED TO BABANANGO TAXI RANK AND TURN BACK TO ULUNDI -PLAZA TAXI RANK USING THE

KZPRERC2798157 - ULUNDI VIA KWACEZA TO VRYHEID (LONG DISTANCE) 12.24

FROM ULUNDI-PLAZA TAXI RANK TURN RIGHT TO JOIN PRINCESS MAGOGO STREET AND TURN RIGHT TO JOIN KING DINIZULU HIGHWAY PROCEED TO JOIN P522, PROCEED TO MADAKA RESERVE LOADING AND OFF LOADING ALONG THE ROAD, PROCEED TO NDINDE RESERVE LOADING AND OFF LOADING ALONG THE ROAD, PROCEED TO MAME RESERVE, LOADING AND OFF LOADING ALONG THE ROAD PROCEED WITH P522\ R66 AND TURN LOADING ALONG THE HOAD, PROCEED TO MAME RESERVE, LOADING AND OFF LOADING ALONG THE HOAD PROCEED WITH PS221 466 AND TURN LEFT TO KWA-CEZA PROCEED TO PHANGODE RESERVE, LOADING AND OFF LOADING ALONG THE ROAD, PROCEED TO EZIMFABENI RESERVE, LOADING AND OFF LOADING ALONG THE ROAD, PROCEED TO DAMBA RESERVE LOADING ALONG THE ROAD, PROCEED TO DAMBA RESERVE LOADING AND OFF LOADING ALONG THE ROAD, PROCEED TO NHLONGA RESERVE LOADING AND OFF LOADING ALONG THE ROAD, PROCEED TO KWA-BRUSH RESERVE LOADING AND OFF LOADING AND TURN BACK TO KWADUVELA USING THE SAME ROUTE.

12.25



LGKZNG33-2022-NOV

1	12.26	KZPRERC2798304 - ULUNDI TO DUNDEE (LONG DISTANCE) FROM ULUNDI TAXI RANK TURN RIGHT TO JOIN PRINCESS MAGOGO AND TURN LEFT TO JOIN KING DINIZULU HIGHWAY JOIN R66, PROCEED TO ULUNDII9 AND TURN RIGHT TO JOIN R34 PROCEED AND TURN LEFT TO JOIN R33, TURN LEFT AND PROCEED WITH R33 TO DUNDEE AND TURN RIGHT TAXI RANK. OFFLOAD AND LOAD PASSENGERS BACK TO ULUNDI USING THE SAME ROUTE.
1	12.27	KZPRERC2798353 - ULUNDI TO NEWCASTLE (LONG DISTANCE) FROM ULUNDI PLAZA TAXI RANK TURN RIGHT TO JOIN PRINCESS MAGOGO TURN LEFT TO JOIN KING DINUZULU HIGHWAY JOIN R66 TURN RIGHT TO JOIN R34 PROCEED AND TURN LEFT TO JOIN R 33 AND TURN LEFT PROCEED AND TURN RIGHT AT BLOOD RIVER INTERSECTION, PROCEED TURN LEFT TO JOIN P483 TURN LEFT TO JOIN N11 TURN RIGHT TO JOIN ALLEN STREET JOIN MURCHISON STREET AND TURN TO NEWCASTLE TAXI RANK USING VOORTREKKER STREET DROP PASSENGERS, PICK UP PASSENGERS AND RETURN TO ULUNDI USING THE SAME ROUTE.
1	12.28	KZPRERC2798402 - ULUNDI TO LADYSMITH (LONG DISTANCE) FROM ULUNDI TAXI RANK TURN RIGHT TO JOIN PRINCESS MAGOGO STREET, TURN LEFT TO JOIN KING DINUZULU HIGHWAY, PROCEED TO ULUNDI 19 TURN RIGHT TO JOIN R34, PROCEED TO R33, PROCEED TO DUNDEE PROCEED TO R602, PROCEED TO N11 BECOMING NEWCASTLE ROAD, PROCEED TO LADYSMITH TAXI RANK ON QUEEN STREET OFF LOADING AND LOADING AND BACK TO ULUNDI USING THE SAME ROUTE.
1	2.29	KZPRERC2798206 - ULUNDI VIA KWADUVELA TO JOHANNESBURG (LONG DISTANCE) FROM ULUNDI TAXI RANK TURN RIGHT TO JOIN PRINCESS MAGOGO STREET AND TURN RIGHT TO JOIN KING DINIZULU HIGHWAY AND TURN LEFT TO JOIN PS22 PROCEED TO MADAKA RESERVE, PROCEED TO MAME RESERVE, PROCEED WITH PS22/R66 AND TURN LEFT TO P487 TO KWACEZA PROCEED TO PHANGODE RESERVE, PROCEED TO EZIMFABENI RESERVE, PROCEED TO DLABANE RESERVE PROCEED, TO DAMBA RESERVE PROCEED TO NHLONGA RESERVE, PROCEED TO KWABRUSH RESERVE, TURN WITH D1722 TO RESERVE, PROCEED TO KWADUVELA RESERVE PROCEED TO THULASIZWEVCEZA HOSPITAL, PROCEED TO MHONGOZINI SCHOOL PROCEED TO WADUVELA LOADING PROCEED TO P487, TURN RIGHT TO JOIN R34, AND TURN RIGHT TOWARDS VRYHEID, AND TURN LEFT TO JOIN R33 TURN RIGHT PROCEED TO JOIN N11 PROCEED TO VOLKRUST PROCEED TO R23, PROCEED TO N3, PROCEED TO M2 PROCEED TO JOIN RISSIK STREET PROCEED TO PARK CITY RANK, LOADING AND DEF LOADING ALONG THE ROAD AND TURN BACK TO IN JUND LUSING THE SAME ROUTE



LGKZNG33-2022-NOV

1)	Application Number: APP0143034	2)	Gazette Number: LGKZNG33-2022-NOV
3)	Applicant: PM NGQULUNGA ID NO. 8204165584087 Association: MAHLABATHINI-ULUNDI TRANS. ASSOCIATION	4)	Applicant Address: P O BOX 84 ULUNDI 3838
5)	Existing Licence Holder: NOT APPLICABLE ID NO. NOT APPLICABLE	6)	Existing Licence Holder Address: NOT APPLICABLE
7)	Type of application: ADD AUTHORISATIONS/ROUTES	8)	Operating Licence Number: LGKZN0803001395
9)	Vehicle Type: MINIBUS	10)	1 X 15 (SEATED) + 0 (STANDING)
11)	Region: ZULULAND		
12.1	KZPRERC2797030 - ULUNDI TO MABEDLANA (LOCAL) FROM ULUNDI PLAZA TAXI RANK TURN RIGHT TO JOIN PRINCESS MAGOGO GUMEDE STREET WHICH BECOMES UMKHULUTSHANE STREET AND TURN ' LOADING AND OFFLOADING ALONG THE ROAD, TURN RIGHT ON THE RESEF OFFLOADING ALONG THE ROAD AND TURN BACK TO ULUNDI PLAZA TAXI RA	TO JOIN RVOIR TA	P734 ROAD TO NDLOVANE HIGH SCHOOL ROAD.GO STRAIGHT, ANKS TOWARDS MHLAHLANE RESERVE LOADING AND
12.2	KZPRERC2797079 - ULUNDI TO MKHAZANA (LOCAL) FROM ULUNDI PLAZA TAXI RANK TURN RIGHT TO JOIN PRINCESS MAGOGO LOADING ALONG THE ROAD STRAIGHT AND PASS MAQHINGA HIGH SCHOOI BACK TOWARDS WHITE UMFOLOZI BRIDGE TOWARDS KWAMJIBHA RESERV ROUTE.	L TURN F	RIGHT TOWARDS GODLUMKHONTO PRIMARY SCHOOL AND TURN
12.3	KZPRERC2797128 - ULUNDI TO UNIT A (LOCAL) FROM ULUNDI PLAZA TAXI RANK TURN RIGHT TO JOIN PRINCESS MAGOGO MNYAMANA ROAD TURN LEFT TO JOIN MFOLOZI STREET AND TURN BACK T		
12.4	KZPRERC2797177 - ULUNDI TO UNIT C & D (LOCAL) FROM ULUNDI PLAZA TAXI RANK TURN RIGHT TO JOIN PRINCESS MAGOGO PASS UNIT C LOADING AND OFF LOADING ALONG THE ROAD PASS, PRINCE SECTION D AND TURN LEFT TO JOIN DR. DENNIS MADIDE STREET PROCEEI THE ROAD TURN RIGHT TO JON F.T MDLALOSE STREET LOADING AND OFF USING THE SAME ROUTE.	DABULA DING TO	AMANZI SCHOOL TURN RIGHT TO JOIN KING SHAKA STREET TO EMTHONJANENI STREET LOADING AND OFF LOADING ALONG
12.5	KZPRERC2797226 - ULUNDI TO MASHONA (LOCAL) FROM ULUNDI PLAZA TAXI RANK TURN RIGHT TO JOIN PRINCESS MAGOGO LOADING ALONG THE ROAD, PASS MAHLABATHINI PRIMARY SCHOOL TURN PROCEED TO ST. FRANCIS HOSPITAL AND TURN BACK TO ULUNDI PLAZA TA	RIGHT 1	TO JOIN P702 LOADING AND OFF LOADING ALONG THE ROAD
12.6	KZPRERC2797275 - ULUNDI TO NKONJENI (LOCAL) FROM ULUNDI PLAZA TAXI RANK TURN RIGHT TO JOIN PRINCESS MAGOGO JOIN P244:MAYIWANE-MASHONA JUNCTION TURN RIGHT WITH D1721 TO NK PROCEED TO KWAPHINDANGENE RESERVE LOADING AND OFF LOADING AL LOADING ALONG THE ROAD, PROCEED WITH D1717 TO VEZUNYAWO AND I RANK USING THE SAME ROUTE.	ONJENI ONG TH	HOSPITAL LOADING AND OFF LOADING ALONG THE ROAD IE ROAD, PROCEED TO KWANGILAZI STORE LOADING AND OFF
12.7	KZPRERC2797324 - ULUNDI TO NHLAZATSHE (LOCAL) FROM ULUNDI PLAZA TAXI RANK TURN RIGHT TO JOIN PRINCESS MAGOGO LEFT WITH P244 PROCEED TO MHLAHLANE RESERVE LOADING AND OFF LO NHLAZATSHE RESERVE LOADING AND OFF LOADING ALONG THE ROAD ANI	DADING A	ALONG THE ROAD, PASS THWASANE HIGH SCHOOL PROCEED TO
12.8	KZPRERC2797373 - ULUNDI TO XOLO \ LOMO (LOCAL) FROM ULUNDI PLAZA TAXI RANK TURN RIGHT TO JOIN PRINCESS MAGOGO RIGHT TO JOIN P702 PROCEED AND PASS MASHONA, PASS ST FRANSIS, PA ROAD AND PROCEED TO XOLO LOADING AND OFF LOADING ALONG THE RI ALONG THE ROAD AND TURN LEFT TO XASANA RESERVE LOADING AND OF LOMO RESERVE LOADING AND OFF LOADING ALONG THE ROAD, PROCEED PROCEED WITH P702 AND PASS LOMO CLINIC LOADING AND OFF LOADING WITHP702 LOADING AND OFF LOADING ALONG THE ROAD AND TURN BACK	SS KWA DAD PR F LOADI TO ISIPI ALONG	VUTHELA RESERVE, LOADING AND OFF LOADING ALONG THE OCEED TO ISPHIVA RESERVE/LOMO LOADING AND OFF LOADING NG ALONG THE ROAD.AND TURN BACK TO P702 PROCEED TO HIVA RESERVE LOADING AND OFF LOADING ALONG THE ROAD THE ROAD AND PASS MTHUNZIWOXOLO SCHOOL PROCEED
12.9	KZPRERC2797422 - ULUNDI TO NTANDAKUWELA (LOCAL). FROM ULUNDI PLAZA TAXI RANK TURN RIGHT TO JOIN PRINCESS MAGOGO RIGHT TO JOIN P702 AND PROCEED TO NTANDAKUWELA RESERVE LOADIN RESERVE LOADING AND OFF LOADING ALONG THE ROAD, PROCEED TO SA ALONG THE ROAD AND TURN BACK TO ULUNDI –PLAZA TAXI RANK USING T	g and c Ngoyan	OFF LOADING ALONG THE ROAD, PROCEED TO MANEKWANE NE RESERVE LOADING AND OFF LOADING AND OFF LOADING
12.10	KZPRERC2797471 - ULUNDI TO WELA (LOCAL) FROM ULUNDI-PLAZA TAXI RANK TURN RIGHT TO JOIN PRINCESS MAGOOG WITH P702 AND TURN RIGHT TO WELA RESERVE LOADING AND OFF LOADIN WITH SAME ROUTE TO ULUNDI-PLAZA TAXI RANK.		
12.11	KZPRERC2797520 - ULUNDI TO ZONDELA (LOCAL) FROM ULUNDI – PLAZA TAXI RANK TURN LEFT TO JOIN PRINCESS MAGOGO JOIN KING MPANDE STREET, PASS KING MAGEBA PUBLIC SCHOOL AND BAC		
12.12	KZPRERC2797569 - ULUNDI TO THOKOZA (LOCAL) FROM ULUNDI – PLAZA TAXI RANK TURN RIGHT TO JOIN PRINCESS MAGOG KING CETSHWAYO HIGHWAYP700 TURN RIGHT TOWARDS THENGISANGAY LOADING ALONG THE ROAD PROCEED TO THOKOZA RESERVE AND RETURI	E PRIMA	RY SCHOOL AND PASS THOKOZA STORE LOADING AND OFF
12.13	KZPRERC2797618 - ULUNDI TO EZIHLABENI (LOCAL) FROM ULUNDI-PLAZA TAXI RANK TURN RIGHT TO JOIN PRINCESS MAGOGO JOIN KING CETSHWAYO)P700 PASS ONDINI MUSEUM TURN LEFT TO NDAYIN ULUNDI PLAZA TAXI RANK WITH SAME ROUTE.		

12.15



GAZETTE

LGKZNG33-2022-NOV

REGION: ALL

KZPRERC2797667 - ULUNDI TO NHLUNGWANE (LOCAL)
FROM ULUNDI - PLAZA TAXI RANK TURN RIGHT TO JOIN PRINCESS MAGOGO AND TURN LEFT TO JOIN KING CETSHWAYO HIGHWAY \P700 PASS
NQUNQE PRIMARY SCHOOL, PASS MLABA TRIBAL AUTHORITY SCHOOL, TURN LEFT TO NTILINGWE RESERVE LOADING AND OFF LOADING ALONG
THE ROAD AND TURN BACK TO P700 TURN LEFT TO KWATHUTHU, PROCEED TO NKONJANE LOADING AND OFF LOADING ALONG THE ROAD, AND
TURN BACK TO P700, TURN LEFT TO NTABANKULU RESERVE LOADING AND OFF LOADING ALONG THE ROAD. TURN BACK TO P700 PROCEED TO
DINDI RESERVE WITH P700 LOADING AND OFF LOADING ALONG THE ROAD ,TURN RIGHT WITH D1702 TO NJOMELWANE RESERVE LOADING AND OFF
LOADING ALONG THE ROAD AND TURN BACK TO P700 PROCEED AND PASS NHLUNGWANE HIGH SCHOOL TURN LEFT TO ZILULWANE RESERVE
LOADING ALONG THE ROAD AND BACK TO P700 PROCEED AND TURN RIGHT WITH D1733 TO NOULWANE RESERVE LOADING AND OFF
LOADING ALONG THE ROAD AND BACK TO P700 PROCEED AND TURN LEFT WITH HLUSHWANA PRIMARY SCHOOL TO BHEKIMBAZO RESERVE AND
BACK TO ULUNDI-PLAZA TAXI RANK USING THE SAME ROUTE. 12.14

BACK TO ULUNDI-PLAZA TAXI RANK USING THE SAME ROUTE KZPRERC2797716 - ULUNDI TO OKHUKHO (LOCAL)

FROM ULUNDI PLAZA TAXI RANK TURN RIGHT TO JOIN PRINCESS MAGOGO STREET, AND TURN LEFT TO JOIN KING DINIZULU HIGHWAY AND TURN LEFT TO KING CETSHWAYO\P700 PASS MGABABA RESERVE LOADING AND OFF LOADING ALONG THE ROAD PROCEED TO OKHUKHO MINE AND TURN BACK TO ULUNDI PLAZA TAXI RANK USING THE SAME ROUTE.

12.16

KZPRERC2797765 - ULUNDI TO DUMANENI (LOCAL) FROM ULUNDI PLAZA TAXI RANK TURN RIGHT TO JOIN PRINCESS MAGOGO STREET AND TURN LEFT TO KING CETSHWAYO\P700 AND TURN RIGHT TO DUMANENI RESERVE LOADING AND OFF LOADING ALONG THE ROAD PASS TSHENILOLWAZI SCHOOL PROCEED TO DUMANENI AND PASS KWAMAYISE STORE AND PROCEED TO EKUJULENI SCHOOL AND TURN BACK TO ULUNDI-PLAZA TAXI RANK USING THE SAME ROUTE

KZPRERC2797814 - ULUNDI TO HLOPHEKHULU (LOCAL) 12.17

FROM ULUNDI-PLAZA TAXI RANK TURN RIGHT TO PRINCESS MAGOGO STREET AND TURN LEFT TO KING DINIZULU HIGHWAY AND TURN LEFT TO KING CETSHWAYO AND TURN LEFT WITH D1700 PROCEED TO HLOPHEKHULU TURN RIGHT TO D1715 PASS KWAGIJIMA STORE AND TURN BACK AND TURN BACK AND TURN BACK AT HLOPHEKHULU RESERVE AND TURN BACK TO ULUNDI-PLAZA TAXI RANK USING THE SAME ROUTE.

12.18

KZPRERC2797863 - ULUNDI TO KWACEZA (LOCAL)
FROM ULUNDI PLAZA TAXI RANK ASSOCIATION TURN RIGHT TO JOIN PRINCESS MAGOGO STREET AND TURN RIGHT TO JOIN KING DINUZULU
HIGHWAY PROCEED TO JOIN P522,PROCEED TO MADAKA RESERVE LOADING AND OFF LOADING ALONG THE ROAD, PROCEED TO NDINDE RESERVE
LOADING AND OFF LOADING ALONG THE ROAD, PROCEED TO MAME RESERVE, LOADING AND OFF LOADING ALONG THE ROAD PROCEED WITH
P52/R66 AND TURN LEFT WITH P487 TO KWACEZA PROCEED TO PHANGODE RESERVE LOADING AND OFF LOADIND ALONG THE ROAD, PROCEED
TO EZIMFABENI RESERVE LOADING AND OFF LOADING ALONG THE ROAD, PROCEED ROAD, PROCEED TO DAMBA RESERVE LOADING AND OFF LOADING ALONG THE ROAD, PROCEED TO MILONGA RESERVE LOADING AND OFF LOADING AND HOSPITAL AND TURN BACK TO CEZA HOSPITAL, PROCEED TO MPHONGOZINI SCHOOL LOADING AND OFF LOADING ALONG THE ROAD AND BACK TO ULUNDI PLAZA TAXI RANK USING THE SAME ROUTE.

12.19

KZPRERC2797912 - ULUNDI TO ISITETEMUN IDLEBE (LOCAL)
FROM ULUNDI-TAXI RANK AND TURN RIGHT TO JOIN PRINCESS MAGOGO STREET AND TURN RIGHT TO JOIN KING DINIZULU HIGHWAY AND TURN
LEFT TO JOIN P244 AND PROCEED PASS NKONJENI AREA, AND PROCEED TO MHLAHLANE RESERVE AND TURN RIGHT TO JOIN P704 PROCEED TO
KWAMAHLEZA RESERVE AND TURN RIGHT TO JOIN 2292, PROCEED TO GOQO RESERVE, PROCEED TO KWANGENETSHENI RESERVE AND TURN BACK
TO JOIN P704, PROCEED AND PASS IDLEBE STORE AND TURN RIGHT TO D1718, PASS IDLEBE SCHOOL AND TURN RIGHT WITH 2293 PROCEED TO
OGODWENI RESERVE PROCEED TO D1718 AND TURN RIGHT WITH P704 PASS MWELASE PRIMARY SCHOOL PROCEED TO MLOVU RESERVE AND
TURN BACK WITH P704 AND TURN RIGHT WITH D1719 TO ISITETEMU RESERVE LOADING AND OFF LOADING ALONG THE ROAD AND TURN BACK TO
ULUNDI -PLAZA TAXI RANK USING THE SAME ROUTE.

12.20 KZPRERC2797961 - ULUNDI TO OSUTHU (LOCAL)

TO FROM ULUNDI PLAZA TAXI RANK TURN RIGHT TO JOIN PRINCESS MAGOGO STREET AND TURN RIGHT TO JOIN KING DINIZULU HIGHWAY PROCEED TO P522 PASS NDINDE RESERVE PROCEED PASS KWAMAME TURN LEFT WITH D1820 TO OSUTU RESERVE LOADING AND OFF LOADING ALONG THE ROAD PROCEED PASS SONKESHANA PRIMARY SCHOOL LOADING AND OFF LOADING ALONG THE ROAD ,PROCEED AND PASS OSUTHU SCHOOL LOADING AND OFF LOADING ALONG THE ROAD PROCEED AND PASS QUEEN KAMSWELI SCHOOL LOADING AND OFF LOADING ALONG THE ROAD AND PROCEED TO OSUTHU TAXI RANK LOADING AND OFF LOADING ALONG THE ROAD AND TURN BACK TO ULUNDI PLAZA TAXI RANK USING THE SAME ROUTE

12.21

KZPRERC2798010 - ULUNDI TO ESIGODIPHOLA (LOCAL)
FROM ULUNDI PLAZA TAXI RANK AND TURN RIGHT TO JOIN PRINCESS MAGOGO STREET AND TURN LEFT TO JOIN KING DINIZULU HIGHWAY AND
TURN RIGHT TO JOIN R34 LOADING AND OFF LOADING ALONG THE ROAD PROCEED AND PASS MAKHOSINI RESERVE AND TURN RIGHT TO
LANDULWAZI PRIMARY SCHOOL AND PROCEED TO ESIGODIPHOLA RESERVE LOADING AND OFF LOADING ALONG THE ROAD, PROCEED AND PASS
LANDULWAZI PRIMARY SCHOOL LOADING AND OFF LOADING ALONG THE ROAD AND TURN BACK TO ULUNDI PLAZA TAXI RANK USING THE SAME ROUTE DETAILED

KZPRERC2798059 - ULUNDI TO DENNY DALTON (LOCAL) FROM ULUNDI PLAZA TAXI RANK AND TURN RIGHT TO JOIN PRINCESS MAGOGO STREET AND TURN LEFT TO JOIN KING DINIZULU HIGHWAY PROCEED TO ULUNDI 19 WITH P52 AND TURN HIGHT TO JOIN PHINCESS MAGGIGS STREET AND TURN LEFT TO JOIN KING DINIZULU HIGHWAY
PROCEED TO ULUNDI 19 WITH P52 AND TURN RIGHT TO JOIN R34, PROCEED TO EMAKHOSINI RESERVE LOADING AND OFF LOADING ALLONG THE
PROCEED AND CROSS MAPHOMA BRIDGE PASS MPOFAZANA CRÈCHE PROCEED TO P47 AND TURN RIGHT TO DENNY DALTON PASS MDUMEZWENI
STORE LOADING AND OFF LOADING ALONG THE ROAD PROCEED AND TURN RIGHT WITH PASS BUHLEBELANGA SCHOOL LOADING AND OFF
LOADING ALONG THE ROAD AND TURN LEFT PASS MPUNGAMHLOPHE POLICE STATION LOADING AND OFF LOADING ALONG THE ROAD PASS
PENTECOSTAL CHURCH LOADING AND OFF LOADING ALONG THE ROAD PROCEED WITH D 3142 LOADING AND OFF LOADING ALONG THE ROAD AND TURN LEFT WITH D 3144 PROCEED TO EZIBOMVU RESERVE AND TURN BACK TO ULUNDI-PLAZA TAXI RANK USING THE SAME ROUTE

12.23

KZPRERC2798108 - ULUNDI TO BABANANGO (LOCAL DISTANCE)
FROM ULUNDI – PLAZA TAXI RANK AND TURN RIGHT TO JOIN PRINCESS MAGOGO STREET AND TURN LEFT TO JOIN KING DINIZULU HIGHWAY, AND
PROCEED TO ULUNDI 19 WITH R 66 TO JOIN R34 PASS EMAKHOSINI RESERVE AND TURN LEFT TO BABANANGO RESERVE WITH P432 LOADING AND
OFF LOADING ALONG THE ROAD PROCEED WITH P432 TO BABANAGO PASS KONINGSDAL FARM PROCEED AND CROSS MPEMBENI BRIDGE
PROCEED TO P250,LOADING AND OFF LOADING ALONG THE ROAD TURN RIGHT TO JOIN P48 PROCEED TO BABANANGO LOADING AND OFF LOADING ALONG THE ROAD, PASS BABANANGO VILLAGE PROCEED TO BABANANGO TAXI RANK AND TURN BACK TO ULUNDI -PLAZA TAXI RANK USING THE

KZPRERC2798157 - ULUNDI VIA KWACEZA TO VRYHEID (LONG DISTANCE) 12.24

FROM ULUNDI-PLAZA TAXI RANK TURN RIGHT TO JOIN PRINCESS MAGOGO STREET AND TURN RIGHT TO JOIN KING DINIZULU HIGHWAY PROCEED TO JOIN P522, PROCEED TO MADAKA RESERVE LOADING AND OFF LOADING ALONG THE ROAD, PROCEED TO NDINDE RESERVE LOADING AND OFF LOADING ALONG THE ROAD, PROCEED TO MAME RESERVE, LOADING AND OFF LOADING ALONG THE ROAD PROCEED WITH P522\ R66 AND TURN LOADING ALONG THE HOAD, PROCEED TO MAME RESERVE, LOADING AND OFF LOADING ALONG THE HOAD PROCEED WITH PS221 466 AND TURN LEFT TO KWA-CEZA PROCEED TO PHANGODE RESERVE, LOADING AND OFF LOADING ALONG THE ROAD, PROCEED TO EZIMFABENI RESERVE, LOADING AND OFF LOADING ALONG THE ROAD, PROCEED TO DAMBA RESERVE LOADING ALONG THE ROAD, PROCEED TO DAMBA RESERVE LOADING AND OFF LOADING ALONG THE ROAD, PROCEED TO NHLONGA RESERVE LOADING AND OFF LOADING ALONG THE ROAD, PROCEED TO KWA-BRUSH RESERVE LOADING AND OFF LOADING AND TURN BACK TO KWADUVELA USING THE SAME ROUTE.

12.25



	12.26	KZPRERC2798304 - ULUNDI TO DUNDEE (LONG DISTANCE) FROM ULUNDI TAXI RANK TURN RIGHT TO JOIN PRINCESS MAGOGO AND TURN LEFT TO JOIN KING DINIZULU HIGHWAY JOIN R66, PROCEED TO ULUNDII9 AND TURN RIGHT TO JOIN R34 PROCEED AND TURN LEFT TO JOIN R33, TURN LEFT AND PROCEED WITH R33 TO DUNDEE AND TURN RIGHT TAXI RANK. OFFLOAD AND LOAD PASSENGERS BACK TO ULUNDI USING THE SAME ROUTE.
	12.27	KZPRERC2798353 - ULUNDI TO NEWCASTLE (LONG DISTANCE) FROM ULUNDI PLAZA TAXI RANK TURN RIGHT TO JOIN PRINCESS MAGOGO TURN LEFT TO JOIN KING DINUZULU HIGHWAY JOIN R66 TURN RIGHT TO JOIN R34 PROCEED AND TURN LEFT TO JOIN R 33 AND TURN LEFT PROCEED AND TURN RIGHT AT BLOOD RIVER INTERSECTION, PROCEED TURN LEFT TO JOIN P483 TURN LEFT TO JOIN N11 TURN RIGHT TO JOIN ALLEN STREET JOIN MURCHISON STREET AND TURN TO NEWCASTLE TAXI RANK USING VOORTREKKER STREET DROP PASSENGERS, PICK UP PASSENGERS AND RETURN TO ULUNDI USING THE SAME ROUTE.
	12.28	KZPRERC2798402 - ULUNDI TO LADYSMITH (LONG DISTANCE) FROM ULUNDI TAXI RANK TURN RIGHT TO JOIN PRINCESS MAGOGO STREET, TURN LEFT TO JOIN KING DINUZULU HIGHWAY, PROCEED TO ULUNDI 19 TURN RIGHT TO JOIN R34, PROCEED TO R33, PROCEED TO DUNDEE PROCEED TO R602, PROCEED TO N11 BECOMING NEWCASTLE ROAD, PROCEED TO LADYSMITH TAXI RANK ON QUEEN STREET OFF LOADING AND LOADING AND BACK TO ULUNDI USING THE SAME ROUTE.
•	12.29	KZPRERC2798206 - ULUNDI VIA KWADUVELA TO JOHANNESBURG (LONG DISTANCE) FROM ULUNDI TAXI RANK TURN RIGHT TO JOIN PRINCESS MAGGGO STREET AND TURN RIGHT TO JOIN KING DINIZULU HIGHWAY AND TURN LEFT TO JOIN PS22 PROCEED TO MADAKA RESERVE, PROCEED TO MAME RESERVE, PROCEED WITH PS22/R66 AND TURN LEFT TO P487 TO KWACEZA PROCEED TO PHANGODE RESERVE, PROCEED TO EZIMFABENI RESERVE, PROCEED TO DLABANE RESERVE PROCEED, TO DAMBA RESERVE PROCEED TO NHLONGA RESERVE, PROCEED TO KWABRUSH RESERVE, TURN WITH D1722 TO RESERVE, PROCEED TO KWADUVELA RESERVE PROCEED TO THULASIZWEVCEZA HOSPITAL, PROCEED TO MHONGOZINI SCHOOL PROCEED TO WADUVELA LOADING PROCEED TO P487, TURN RIGHT TO JOIN R34, AND TURN RIGHT TOWARDS VRYHEID, AND TURN LEFT TO JOIN R33 TURN RIGHT PROCEED TO JOIN N11 PROCEED TO VOLKRUST PROCEED TO R23, PROCEED TO N3, PROCEED TO M2 PROCEED TO JOIN RISHIK STREET PROCEED TO PARK CITY RANK, LOADING AND DEFLOADING ALONG THE ROAD AND TURN BACK TO ILLIUND LISING THE SAME ROLLE.



LGKZNG33-2022-NOV

1)	Application Number: APP0143035	2)	Gazette Number: LGKZNG33-2022-NOV
3)	Applicant: ZJ ZULU ID NO. 5703175468085 Association: MAHLABATHINI-ULUNDI TRANS. ASSOCIATION	4)	Applicant Address: PO BOX 7297 MAHALABATHINI 3865
5)	Existing Licence Holder: NOT APPLICABLE ID NO. NOT APPLICABLE	6)	Existing Licence Holder Address: NOT APPLICABLE
7)	Type of application: ADD AUTHORISATIONS/ROUTES	8)	Operating Licence Number: LGKZN0803001595
9)	Vehicle Type: MINIBUS	10)	1 X 15 (SEATED) + 0 (STANDING)
11)	Region: ZULULAND		
12.1	KZPRERC2797030 - ULUNDI TO MABEDLANA (LOCAL) FROM ULUNDI PLAZA TAXI RANK TURN RIGHT TO JOIN PRINCESS MAGOGG GUMEDE STREET WHICH BECOMES UMKHULUTSHANE STREET AND TURN LOADING AND OFFLOADING ALONG THE ROAD, TURN RIGHT ON THE RESE OFFLOADING ALONG THE ROAD AND TURN BACK TO ULUNDI PLAZA TAXI R	TO JOIN RVOIR T	P734 ROAD TO NDLOVANE HIGH SCHOOL ROAD.GO STRAIGHT, ANKS TOWARDS MHLAHLANE RESERVE LOADING AND
12.2	KZPRERC2797079 - ULUNDI TO MKHAZANA (LOCAL) FROM ULUNDI PLAZA TAXI RANK TURN RIGHT TO JOIN PRINCESS MAGOGO LOADING ALONG THE ROAD STRAIGHT AND PASS MAQHINGA HIGH SCHOO BACK TOWARDS WHITE UMFOLOZI BRIDGE TOWARDS KWAMJIBHA RESER' ROUTE.	L TURN	RIGHT TOWARDS GODLUMKHONTO PRIMARY SCHOOL AND TURN
12.3	KZPRERC2797128 - ULUNDI TO UNIT A (LOCAL) FROM ULUNDI PLAZA TAXI RANK TURN RIGHT TO JOIN PRINCESS MAGOGO MNYAMANA ROAD TURN LEFT TO JOIN MFOLOZI STREET AND TURN BACK		
12.4	KZPRERC2797177 - ULUNDI TO UNIT C & D (LOCAL) FROM ULUNDI PLAZA TAXI RANK TURN RIGHT TO JOIN PRINCESS MAGOGO PASS UNIT C LOADING AND OFF LOADING ALONG THE ROAD PASS, PRINCE SECTION D AND TURN LEFT TO JOIN DR. DENNIS MADIDE STREET PROCEE THE ROAD TURN RIGHT TO JON F.T MDLALOSE STREET LOADING AND OFF USING THE SAME ROUTE.	DABULA DING TO	AMANZI SCHOOL TURN RIGHT TO JOIN KING SHAKA STREET TO EMTHONJANENI STREET LOADING AND OFF LOADING ALONG
12.5	KZPRERC2797226 - ULUNDI TO MASHONA (LOCAL) FROM ULUNDI PLAZA TAXI RANK TURN RIGHT TO JOIN PRINCESS MAGOGG LOADING ALONG THE ROAD, PASS MAHLABATHINI PRIMARY SCHOOL TURN PROCEED TO ST. FRANCIS HOSPITAL AND TURN BACK TO ULUNDI PLAZA T	RIGHT '	TO JOIN P702 LOADING AND OFF LOADING ALONG THE ROAD
12.6	KZPRERC2797275 - ULUNDI TO NKONJENI (LOCAL) FROM ULUNDI PLAZA TAXI RANK TURN RIGHT TO JOIN PRINCESS MAGOGO JOIN P244/MAYIWANE-MASHONA JUNCTION TURN RIGHT WITH D1721 TO NI PROCEED TO KWAPHINDANGENE RESERVE LOADING AND OFF LOADING A LOADING ALONG THE ROAD, PROCEED WITH D1717 TO VEZUNYAWO AND RANK USING THE SAME ROUTE.	KONJENI LONG TH	HOSPITAL LOADING AND OFF LOADING ALONG THE ROAD HE ROAD, PROCEED TO KWANGILAZI STORE LOADING AND OFF
12.7	KZPRERC2797324 - ULUNDI TO NHLAZATSHE (LOCAL) FROM ULUNDI PLAZA TAXI RANK TURN RIGHT TO JOIN PRINCESS MAGOGG LEFT WITH P244 PROCEED TO MHLAHLANE RESERVE LOADING AND OFF LO NHLAZATSHE RESERVE LOADING AND OFF LOADING ALONG THE ROAD AN	DADING.	ALONG THE ROAD, PASS THWASANE HIGH SCHOOL PROCEED TO
12.8	KZPRERC2797373 - ULUNDI TO XOLO \ LOMO (LOCAL) FROM ULUNDI PLAZA TAXI RANK TURN RIGHT TO JOIN PRINCESS MAGOGC RIGHT TO JOIN P702 PROCEED AND PASS MASHONA, PASS ST FRANSIS, P, ROAD AND PROCEED TO XOLO LOADING AND OFF LOADING ALONG THE R ALONG THE ROAD AND TURN LEFT TO XASANA RESERVE LOADING AND OF LOMO RESERVE LOADING AND OFF LOADING ALONG THE ROAD ,PROCEEL PROCEED WITH P702 AND PASS LOMO CLINIC LOADING AND OFF LOADING WITHP702 LOADING AND OFF LOADING ALONG THE ROAD AND TURN BACK	ASS KWA OAD PR FF LOAD TO ISIP ALONG	IVUTHELA RESERVE, LOADING AND OFF LOADING ALONG THE OCEED TO ISPHIVA RESERVELOMO LOADING AND OFF LOADING ING ALONG THE ROAD AND TURN BACK TO P702 PROCEED TO HIVA RESERVE LOADING AND OFF LOADING ALONG THE ROAD THE ROAD AND PASS MTHUNZIWOXOLO SCHOOL PROCEED
12.9	KZPRERC2797422 - ULUNDI TO NTANDAKUWELA (LOCAL). FROM ULUNDI PLAZA TAXI RANK TURN RIGHT TO JOIN PRINCESS MAGOGC RIGHT TO JOIN P702 AND PROCEED TO NTANDAKUWELA RESERVE LOADIN RESERVE LOADING AND OFF LOADING ALONG THE ROAD, PROCEED TO SA ALONG THE ROAD AND TURN BACK TO ULUNDI –PLAZA TAXI RANK USING T	IG AND C	OFF LOADING ALONG THE ROAD, PROCEED TO MANEKWANE NE RESERVE LOADING AND OFF LOADING AND OFF LOADING
12.10	KZPRERC2797471 - ULUNDI TO WELA (LOCAL) FROM ULUNDI-PLAZA TAXI RANK TURN RIGHT TO JOIN PRINCESS MAGOOG WITH P702 AND TURN RIGHT TO WELA RESERVE LOADING AND OFF LOADI WITH SAME ROUTE TO ULUNDI-PLAZA TAXI RANK.		
12.11	KZPRERC2797520 - ULUNDI TO ZONDELA (LOCAL) FROM ULUNDI – PLAZA TAXI RANK TURN LEFT TO JOIN PRINCESS MAGOGO JOIN KING MPANDE STREET, PASS KING MAGEBA PUBLIC SCHOOL AND BA		
12.12	KZPRERC2797569 - ULUNDI TO THOKOZA (LOCAL) FROM ULUNDI – PLAZA TAXI RANK TURN RIGHT TO JOIN PRINCESS MAGOG KING CETSHWAYO HIGHWAYNP700 TURN RIGHT TOWARDS THENGISANGAN LOADING ALONG THE ROAD PROCEED TO THOKOZA RESERVE AND RETUF	'E PRIMA	RY SCHOOL AND PASS THOKOZA STORE LOADING AND OFF
12.13	KZPRERC2797618 - ULUNDI TO EZIHLABENI (LOCAL) FROM ULUNDI-PLAZA TAXI RANK TURN RIGHT TO JOIN PRINCESS MAGOGO JOIN KING CETSHWAYON-POO PASS ONDINI MUSEUM TURN LEFT TO NDAYI ULUNDI PLAZA TAXI RANK WITH SAME ROUTE.		



LGKZNG33-2022-NOV

REGION: ALL

12.14

KZPRERC2797667 - ULUNDI TO NHLUNGWANE (LOCAL)
FROM ULUNDI - PLAZA TAXI RANK TURN RIGHT TO JOIN PRINCESS MAGOGO AND TURN LEFT TO JOIN KING CETSHWAYO HIGHWAY \P700 PASS
NQUNQE PRIMARY SCHOOL, PASS MLABA TRIBAL AUTHORITY SCHOOL, TURN LEFT TO NTILINGWE RESERVE LOADING AND OFF LOADING ALONG
THE ROAD AND TURN BACK TO P700 TURN LEFT TO KWATHUTHU, PROCEED TO NKONJANE LOADING AND OFF LOADING ALONG THE ROAD, AND
TURN BACK TO P700, TURN LEFT TO NTABANKULU RESERVE LOADING AND OFF LOADING ALONG THE ROAD. TURN BACK TO P700 PROCEED TO
DINDI RESERVE WITH P700 LOADING AND OFF LOADING ALONG THE ROAD, TURN RIGHT WITH D1702 TO NJOMELWANE RESERVE LOADING AND OFF
LOADING ALONG THE ROAD AND TURN BACK TO P700 PROCEED AND PASS NHLUNGWANE HIGH SCHOOL TURN LEFT TO ZILULWANE RESERVE
LOADING ALONG THE ROAD AND BACK TO P700 PROCEED AND TURN RIGHT WITH D1733 TO NOULWANE RESERVE LOADING AND OFF
LOADING ALONG THE ROAD AND BACK TO P700 PROCEED AND TURN LEFT WITH HLUSHWANA PRIMARY SCHOOL TO BHEKIMBAZO RESERVE AND
BACK TO ULUNDI-PLAZA TAXI RANK USING THE SAME ROUTE. BACK TO ULUNDI-PLAZA TAXI RANK USING THE SAME ROUTE

12.15 KZPRERC2797716 - ULUNDI TO OKHUKHO (LOCAL)

FROM ULUNDI PLAZA TAXI RANK TURN RIGHT TO JOIN PRINCESS MAGOGO STREET, AND TURN LEFT TO JOIN KING DINIZULU HIGHWAY AND TURN LEFT TO KING CETSHWAYO\P700 PASS MGABABA RESERVE LOADING AND OFF LOADING ALONG THE ROAD PROCEED TO OKHUKHO MINE AND TURN BACK TO ULUNDI PLAZA TAXI RANK USING THE SAME ROUTE.

12.16

KZPRERC2797765 - ULUNDI TO DUMANENI (LOCAL) FROM ULUNDI PLAZA TAXI RANK TURN RIGHT TO JOIN PRINCESS MAGOGO STREET AND TURN LEFT TO KING CETSHWAYO\P700 AND TURN RIGHT TO DUMANENI RESERVE LOADING AND OFF LOADING ALONG THE ROAD PASS TSHENILOLWAZI SCHOOL PROCEED TO DUMANENI AND PASS KWAMAYISE STORE AND PROCEED TO EKUJULENI SCHOOL AND TURN BACK TO ULUNDI-PLAZA TAXI RANK USING THE SAME ROUTE

12.17 KZPRERC2797814 - ULUNDI TO HLOPHEKHULU (LOCAL)

FROM ULUNDI-PLAZA TAXI RANK TURN RIGHT TO PRINCESS MAGOGO STREET AND TURN LEFT TO KING DINIZULU HIGHWAY AND TURN LEFT TO KING CETSHWAYO AND TURN LEFT WITH D1700 PROCEED TO HLOPHEKHULU TURN RIGHT TO D1715 PASS KWAGIJIMA STORE AND TURN BACK AND TURN BACK AND TURN BACK AT HLOPHEKHULU RESERVE AND TURN BACK TO ULUNDI-PLAZA TAXI RANK USING THE SAME ROUTE.

12.18

KZPRERC2797863 - ULUNDI TO KWACEZA (LOCAL)
FROM ULUNDI PLAZA TAXI RANK ASSOCIATION TURN RIGHT TO JOIN PRINCESS MAGOGO STREET AND TURN RIGHT TO JOIN KING DINUZULU
HIGHWAY PROCEED TO JOIN P522,PROCEED TO MADAKA RESERVE LOADING AND OFF LOADING ALONG THE ROAD, PROCEED TO NDINDE RESERVE
LOADING AND OFF LOADING ALONG THE ROAD, PROCEED TO MAME RESERVE, LOADING AND OFF LOADING ALONG THE ROAD PROCEED WITH
P52/R66 AND TURN LEFT WITH P487 TO KWACEZA PROCEED TO PHANGODE RESERVE LOADING AND OFF LOADIND ALONG THE ROAD, PROCEED
TO EZIMFABENI RESERVE LOADING AND OFF LOADING ALONG THE ROAD, PROCEED ROAD, PROCEED TO DAMBA RESERVE LOADING AND OFF LOADING ALONG THE ROAD, PROCEED TO MILONGA RESERVE LOADING AND OFF LOADING AND HOSPITAL AND TURN BACK TO CEZA HOSPITAL, PROCEED TO MPHONGOZINI SCHOOL LOADING AND OFF LOADING ALONG THE ROAD AND BACK TO ULUNDI PLAZA TAXI RANK USING THE SAME ROUTE.

12.19

KZPRERC2797912 - ULUNDI TO ISITETEMUN IDLEBE (LOCAL)
FROM ULUNDI-TAXI RANK AND TURN RIGHT TO JOIN PRINCESS MAGOGO STREET AND TURN RIGHT TO JOIN KING DINIZULU HIGHWAY AND TURN
LEFT TO JOIN P244 AND PROCEED PASS NKONJENI AREA, AND PROCEED TO MHLAHLANE RESERVE AND TURN RIGHT TO JOIN P704 PROCEED TO
KWAMAHLEZA RESERVE AND TURN RIGHT TO JOIN 2292, PROCEED TO GOQO RESERVE, PROCEED TO KWANGENETSHENI RESERVE AND TURN BACK
TO JOIN P704, PROCEED AND PASS IDLEBE STORE AND TURN RIGHT TO D1718, PASS IDLEBE SCHOOL AND TURN RIGHT WITH 2293 PROCEED TO
OGODWENI RESERVE PROCEED TO D1718 AND TURN RIGHT WITH P704 PASS MWELASE PRIMARY SCHOOL PROCEED TO MLOVU RESERVE AND
TURN BACK WITH P704 AND TURN RIGHT WITH D1719 TO ISITETEMU RESERVE LOADING AND OFF LOADING ALONG THE ROAD AND TURN BACK TO
ULUNDI -PLAZA TAXI RANK USING THE SAME ROUTE.

12.20 KZPRERC2797961 - ULUNDI TO OSUTHU (LOCAL)

TO FROM ULUNDI PLAZA TAXI RANK TURN RIGHT TO JOIN PRINCESS MAGOGO STREET AND TURN RIGHT TO JOIN KING DINIZULU HIGHWAY PROCEED TO P522 PASS NDINDE RESERVE PROCEED PASS KWAMAME TURN LEFT WITH D1820 TO OSUTU RESERVE LOADING AND OFF LOADING ALONG THE ROAD PROCEED PASS SONKESHANA PRIMARY SCHOOL LOADING AND OFF LOADING ALONG THE ROAD ,PROCEED AND PASS OSUTHU SCHOOL LOADING AND OFF LOADING ALONG THE ROAD PROCEED AND PASS QUEEN KAMSWELI SCHOOL LOADING AND OFF LOADING ALONG THE ROAD AND PROCEED TO OSUTHU TAXI RANK LOADING AND OFF LOADING ALONG THE ROAD AND TURN BACK TO ULUNDI PLAZA TAXI RANK USING THE SAME ROUTE

12.21

KZPRERC2798010 - ULUNDI TO ESIGODIPHOLA (LOCAL)
FROM ULUNDI PLAZA TAXI RANK AND TURN RIGHT TO JOIN PRINCESS MAGOGO STREET AND TURN LEFT TO JOIN KING DINIZULU HIGHWAY AND
TURN RIGHT TO JOIN R34 LOADING AND OFF LOADING ALONG THE ROAD PROCEED AND PASS MAKHOSINI RESERVE AND TURN RIGHT TO
LANDULWAZI PRIMARY SCHOOL AND PROCEED TO ESIGODIPHOLA RESERVE LOADING AND OFF LOADING ALONG THE ROAD, PROCEED AND PASS
LANDULWAZI PRIMARY SCHOOL LOADING AND OFF LOADING ALONG THE ROAD AND TURN BACK TO ULUNDI PLAZA TAXI RANK USING THE SAME ROUTE DETAILED

KZPRERC2798059 - ULUNDI TO DENNY DALTON (LOCAL) FROM ULUNDI PLAZA TAXI RANK AND TURN RIGHT TO JOIN PRINCESS MAGOGO STREET AND TURN LEFT TO JOIN KING DINIZULU HIGHWAY PROCEED TO ULUNDI 19 WITH P52 AND TURN HIGHT TO JOIN PHINCESS MAGGIGS STREET AND TURN LEFT TO JOIN KING DINIZULU HIGHWAY
PROCEED TO ULUNDI 19 WITH P52 AND TURN RIGHT TO JOIN R34, PROCEED TO EMAKHOSINI RESERVE LOADING AND OFF LOADING ALLONG THE
PROCEED AND CROSS MAPHOMA BRIDGE PASS MPOFAZANA CRÈCHE PROCEED TO P47 AND TURN RIGHT TO DENNY DALTON PASS MDUMEZWENI
STORE LOADING AND OFF LOADING ALONG THE ROAD PROCEED AND TURN RIGHT WITH PASS BUHLEBELANGA SCHOOL LOADING AND OFF
LOADING ALONG THE ROAD AND TURN LEFT PASS MPUNGAMHLOPHE POLICE STATION LOADING AND OFF LOADING ALONG THE ROAD PASS
PENTECOSTAL CHURCH LOADING AND OFF LOADING ALONG THE ROAD PROCEED WITH D 3142 LOADING AND OFF LOADING ALONG THE ROAD AND TURN LEFT WITH D 3144 PROCEED TO EZIBOMVU RESERVE AND TURN BACK TO ULUNDI-PLAZA TAXI RANK USING THE SAME ROUTE

12.23

KZPRERC2798108 - ULUNDI TO BABANANGO (LOCAL DISTANCE)
FROM ULUNDI – PLAZA TAXI RANK AND TURN RIGHT TO JOIN PRINCESS MAGOGO STREET AND TURN LEFT TO JOIN KING DINIZULU HIGHWAY, AND
PROCEED TO ULUNDI 19 WITH R 66 TO JOIN R34 PASS EMAKHOSINI RESERVE AND TURN LEFT TO BABANANGO RESERVE WITH P432 LOADING AND
OFF LOADING ALONG THE ROAD PROCEED WITH P432 TO BABANAGO PASS KONINGSDAL FARM PROCEED AND CROSS MPEMBENI BRIDGE
PROCEED TO P250,LOADING AND OFF LOADING ALONG THE ROAD TURN RIGHT TO JOIN P48 PROCEED TO BABANANGO LOADING AND OFF LOADING ALONG THE ROAD, PASS BABANANGO VILLAGE PROCEED TO BABANANGO TAXI RANK AND TURN BACK TO ULUNDI -PLAZA TAXI RANK USING THE

KZPRERC2798157 - ULUNDI VIA KWACEZA TO VRYHEID (LONG DISTANCE) 12.24

FROM ULUNDI-PLAZA TAXI RANK TURN RIGHT TO JOIN PRINCESS MAGOGO STREET AND TURN RIGHT TO JOIN KING DINIZULU HIGHWAY PROCEED TO JOIN P522, PROCEED TO MADAKA RESERVE LOADING AND OFF LOADING ALONG THE ROAD, PROCEED TO NDINDE RESERVE LOADING AND OFF LOADING ALONG THE ROAD, PROCEED TO MAME RESERVE, LOADING AND OFF LOADING ALONG THE ROAD PROCEED WITH P522\ R66 AND TURN LOADING ALONG THE HOAD, PROCEED TO MAME RESERVE, LOADING AND OFF LOADING ALONG THE HOAD PROCEED WITH PS221 466 AND TURN LEFT TO KWA-CEZA PROCEED TO PHANGODE RESERVE, LOADING AND OFF LOADING ALONG THE ROAD, PROCEED TO EZIMFABENI RESERVE, LOADING AND OFF LOADING ALONG THE ROAD, PROCEED TO DAMBA RESERVE LOADING ALONG THE ROAD, PROCEED TO DAMBA RESERVE LOADING AND OFF LOADING ALONG THE ROAD, PROCEED TO NHLONGA RESERVE LOADING AND OFF LOADING ALONG THE ROAD, PROCEED TO KWA-BRUSH RESERVE LOADING AND OFF LOADING AND TURN BACK TO KWADUVELA USING THE SAME ROUTE.

12.25



12	.26	KZPRERC2798304 - ULUNDI TO DUNDEE (LONG DISTANCE) FROM ULUNDI TAXI RANK TURN RIGHT TO JOIN PRINCESS MAGOGO AND TURN LEFT TO JOIN KING DINIZULU HIGHWAY JOIN R66, PROCEED TO ULUNDI19 AND TURN RIGHT TO JOIN R34 PROCEED AND TURN LEFT TO JOIN R33, TURN LEFT AND PROCEED WITH R33 TO DUNDEE AND TURN RIGHT TAXI RANK. OFFLOAD AND LOAD PASSENGERS BACK TO ULUNDI USING THE SAME ROUTE.
12	.27	KZPRERC2798353 - ULUNDI TO NEWCASTLE (LONG DISTANCE) FROM ULUNDI PLAZA TAXI RANK TURN RIGHT TO JOIN PRINCESS MAGOGO TURN LEFT TO JOIN KING DINUZULU HIGHWAY JOIN R66 TURN RIGHT TO JOIN R34 PROCEED AND TURN LEFT TO JOIN R 33 AND TURN LEFT PROCEED AND TURN RIGHT AT BLOOD RIVER INTERSECTION, PROCEED TURN LEFT TO JOIN P483 TURN LEFT TO JOIN N11 TURN RIGHT TO JOIN ALLEN STREET JOIN MURCHISON STREET AND TURN TO NEWCASTLE TAXI RANK USING VOORTREKKER STREET DROP PASSENGERS, PICK UP PASSENGERS AND RETURN TO ULUNDI USING THE SAME ROUTE.
12	.28	KZPRERC2798402 - ULUNDI TO LADYSMITH (LONG DISTANCE) FROM ULUNDI TAXI RANK TURN RIGHT TO JOIN PRINCESS MAGOGO STREET, TURN LEFT TO JOIN KING DINUZULU HIGHWAY, PROCEED TO ULUNDI 19 TURN RIGHT TO JOIN R34, PROCEED TO R33, PROCEED TO DUNDEE PROCEED TO R602, PROCEED TO N11 BECOMING NEWCASTLE ROAD, PROCEED TO LADYSMITH TAXI RANK ON QUEEN STREET OFF LOADING AND LOADING AND BACK TO ULUNDI USING THE SAME ROUTE.
12	.29	KZPRERC2798206 - ULUNDI VIA KWADUVELA TO JOHANNESBURG (LONG DISTANCE) FROM ULUNDI TAXI RANK TURN RIGHT TO JOIN PRINCESS MAGOGO STREET AND TURN RIGHT TO JOIN KING DINIZULU HIGHWAY AND TURN LEFT TO JOIN P522 PROCEED TO MADAKA RESERVE, PROCEED TO MAME RESERVE, PROCEED WITH P522/R66 AND TURN LEFT TO P487 TO KWACEZA PROCEED TO PHANGODE RESERVE, PROCEED TO EZIMFABENI RESERVE, PROCEED TO DLABANE RESERVE PROCEED, TO DAMBA RESERVE PROCEED TO NHLONGA RESERVE, PROCEED TO KWABRUSH RESERVE, TURN WITH D1722 TO RESERVE, PROCEED TO KWADUVELA RESERVE PROCEED TO THULASIZWEVCEZA HOSPITAL, PROCEED TO MONGOZINI SCHOOL PROCEED TO KWADUVELA LOADING PROCEED TO 4487, TURN RIGHT TO JOIN R34, AND TURN RIGHT TOWARDS VRYHEID, AND TURN LEFT TO JOIN R33 TURN RIGHT PROCEED TO JOIN N11 PROCEED TO VOLKRUST PROCEED TO R23, PROCEED TO N3, PROCEED TO M2 PROCEED TO JOIN RISSIK STREET PROCEED TO PARK CITY RANK, LOADING AND OFF LOADING ALONG THE ROAD AND TURN BACK TO ULUNDI USING THE SAME ROUTE.



LGKZNG33-2022-NOV

1)	Application Number: APP0143037	2)	Gazette Number: LGKZNG33-2022-NOV
3)	Applicant: AD ZULU ID NO. 5905045284085 Association: MAHLABATHINI-ULUNDI TRANS. ASSOCIATION	4)	Applicant Address: P O BOX 25 NONGOMA 3865
5)	Existing Licence Holder: NOT APPLICABLE ID NO. NOT APPLICABLE	6)	Existing Licence Holder Address: NOT APPLICABLE
7)	Type of application: ADD AUTHORISATIONS/ROUTES	8)	Operating Licence Number: LGKZN0803001194
9)	Vehicle Type: MINIBUS	10)	1 X 15 (SEATED) + 0 (STANDING)
11)	Region: ZULULAND		
12.1	KZPRERC2797030 - ULUNDI TO MABEDLANA (LOCAL) FROM ULUNDI PLAZA TAXI RANK TURN RIGHT TO JOIN PRINCESS MAGOGO GUMEDE STREET WHICH BECOMES UMKHULUTSHANE STREET AND TURN ' LOADING AND OFFLOADING ALONG THE ROAD, TURN RIGHT ON THE RESE OFFLOADING ALONG THE ROAD AND TURN BACK TO ULUNDI PLAZA TAXI RA	TO JOIN RVOIR TA	P734 ROAD TO NDLOVANE HIGH SCHOOL ROAD.GO STRAIGHT, ANKS TOWARDS MHLAHLANE RESERVE LOADING AND
12.2	KZPRERC2797079 - ULUNDI TO MKHAZANA (LOCAL) FROM ULUNDI PLAZA TAXI RANK TURN RIGHT TO JOIN PRINCESS MAGOGO LOADING ALONG THE ROAD STRAIGHT AND PASS MAQHINGA HIGH SCHOOI BACK TOWARDS WHITE UMFOLOZI BRIDGE TOWARDS KWAMJIBHA RESERV ROUTE.	L TURN I	RIGHT TOWARDS GODLUMKHONTO PRIMARY SCHOOL AND TURN
12.3	KZPRERC2797128 - ULUNDI TO UNIT A (LOCAL) FROM ULUNDI PLAZA TAXI RANK TURN RIGHT TO JOIN PRINCESS MAGOGO MNYAMANA ROAD TURN LEFT TO JOIN MFOLOZI STREET AND TURN BACK T		
12.4	KZPRERC2797177 - ULUNDI TO UNIT C & D (LOCAL) FROM ULUNDI PLAZA TAXI RANK TURN RIGHT TO JOIN PRINCESS MAGOGO PASS UNIT C LOADING AND OFF LOADING ALONG THE ROAD PASS, PRINCE SECTION D AND TURN LEFT TO JOIN DR. DENNIS MADIDE STREET PROCEEI THE ROAD TURN RIGHT TO JON F.T MDLALOSE STREET LOADING AND OFF USING THE SAME ROUTE.	DABULA DING TO	AMANZI SCHOOL TURN RIGHT TO JOIN KING SHAKA STREET TO EMTHONJANENI STREET LOADING AND OFF LOADING ALONG
12.5	KZPRERC2797226 - ULUNDI TO MASHONA (LOCAL) FROM ULUNDI PLAZA TAXI RANK TURN RIGHT TO JOIN PRINCESS MAGOGO LOADING ALONG THE ROAD, PASS MAHLABATHINI PRIMARY SCHOOL TURN PROCEED TO ST. FRANCIS HOSPITAL AND TURN BACK TO ULUNDI PLAZA TA	RIGHT	TO JOIN P702 LOADING AND OFF LOADING ALONG THE ROAD
12.6	KZPRERC2797275 - ULUNDI TO NKONJENI (LOCAL) FROM ULUNDI PLAZA TAXI RANK TURN RIGHT TO JOIN PRINCESS MAGOGO JOIN P244MAYIWANE-MASHONA JUNCTION TURN RIGHT WITH D1721 TO NK PROCEED TO KWAPHINDANGENE RESERVE LOADING AND OFF LOADING AL LOADING ALONG THE ROAD, PROCEED WITH D1717 TO VEZUNYAWO AND RANK USING THE SAME ROUTE.	CONJENI LONG TH	HOSPITAL LOADING AND OFF LOADING ALONG THE ROAD IE ROAD, PROCEED TO KWANGILAZI STORE LOADING AND OFF
12.7	KZPRERC2797324 - ULUNDI TO NHLAZATSHE (LOCAL) FROM ULUNDI PLAZA TAXI RANK TURN RIGHT TO JOIN PRINCESS MAGOGO LEFT WITH P244 PROCEED TO MHLAHLANE RESERVE LOADING AND OFF LO NHLAZATSHE RESERVE LOADING AND OFF LOADING ALONG THE ROAD ANI	ADING A	ALONG THE ROAD, PASS THWASANE HIGH SCHOOL PROCEED TO
12.8	KZPRERC2797373 - ULUNDI TO XOLO \ LOMO (LOCAL) FROM ULUNDI PLAZA TAXI RANK TURN RIGHT TO JOIN PRINCESS MAGOGO RIGHT TO JOIN P702 PROCEED AND PASS MASHONA, PASS ST FRANSIS, PA ROAD AND PROCEED TO XOLO LOADING AND OFF LOADING ALONG THE RI ALONG THE ROAD AND TURN LEFT TO XASANA RESERVE LOADING AND OF LOMO RESERVE LOADING AND OFF LOADING ALONG THE ROAD, PROCEED PROCEED WITH P702 AND PASS LOMO CLINIC LOADING AND OFF LOADING WITHP702 LOADING AND OFF LOADING ALONG THE ROAD AND TURN BACK	SS KWA DAD PR F LOADI TO ISIPI ALONG	VUTHELA RESERVE, LOADING AND OFF LOADING ALONG THE OCEED TO ISPHIVA RESERVELLOMO LOADING AND OFF LOADING NG ALONG THE ROAD.AND TURN BACK TO P702 PROCEED TO HIVA RESERVE LOADING AND OFF LOADING ALONG THE ROAD THE ROAD AND PASS MTHUNZIWOXOLO SCHOOL PROCEED
12.9	KZPRERC2797422 - ULUNDI TO NTANDAKUWELA (LOCAL). FROM ULUNDI PLAZA TAXI RANK TURN RIGHT TO JOIN PRINCESS MAGOGO RIGHT TO JOIN P702 AND PROCEED TO NTANDAKUWELA RESERVE LOADIN RESERVE LOADING AND OFF LOADING ALONG THE ROAD, PROCEED TO SA ALONG THE ROAD AND TURN BACK TO ULUNDI –PLAZA TAXI RANK USING T	g and c Ngoyai	OFF LOADING ALONG THE ROAD, PROCEED TO MANEKWANE NE RESERVE LOADING AND OFF LOADING AND OFF LOADING
12.10	KZPRERC2797471 - ULUNDI TO WELA (LOCAL) FROM ULUNDI-PLAZA TAXI RANK TURN RIGHT TO JOIN PRINCESS MAGOOG WITH P702 AND TURN RIGHT TO WELA RESERVE LOADING AND OFF LOADIN WITH SAME ROUTE TO ULUNDI-PLAZA TAXI RANK.		
12.11	KZPRERC2797520 - ULUNDI TO ZONDELA (LOCAL) FROM ULUNDI – PLAZA TAXI RANK TURN LEFT TO JOIN PRINCESS MAGOGO JOIN KING MPANDE STREET, PASS KING MAGEBA PUBLIC SCHOOL AND BAC		
12.12	KZPRERC2797569 - ULUNDI TO THOKOZA (LOCAL) FROM ULUNDI – PLAZA TAXI RANK TURN RIGHT TO JOIN PRINCESS MAGOG KING CETSHWAYO HIGHWAYP700 TURN RIGHT TOWARDS THENGISANGAY LOADING ALONG THE ROAD PROCEED TO THOKOZA RESERVE AND RETURI	E PRIMA	RY SCHOOL AND PASS THOKOZA STORE LOADING AND OFF
12.13	KZPRERC2797618 - ULUNDI TO EZIHLABENI (LOCAL) FROM ULUNDI-PLAZA TAXI RANK TURN RIGHT TO JOIN PRINCESS MAGOGO JOIN KING CETSHWAYO\P700 PASS ONDINI MUSEUM TURN LEFT TO NDAYIN ULUNDI PLAZA TAXI RANK WITH SAME ROUTE.		
	OLONDIT EAZA TAXITTANIK WITH GAME HOUTE.		



LGKZNG33-2022-NOV

REGION: ALL

KZPRERC2797667 - ULUNDI TO NHLUNGWANE (LOCAL)
FROM ULUNDI - PLAZA TAXI RANK TURN RIGHT TO JOIN PRINCESS MAGOGO AND TURN LEFT TO JOIN KING CETSHWAYO HIGHWAY \P700 PASS
NQUNQE PRIMARY SCHOOL, PASS MLABA TRIBAL AUTHORITY SCHOOL, TURN LEFT TO NTILINGWE RESERVE LOADING AND OFF LOADING ALONG
THE ROAD AND TURN BACK TO P700 TURN LEFT TO KWATHUTHU, PROCEED TO NKONJANE LOADING AND OFF LOADING ALONG THE ROAD, AND
TURN BACK TO P700, TURN LEFT TO NTABANKULU RESERVE LOADING AND OFF LOADING ALONG THE ROAD. TURN BACK TO P700 PROCEED TO
DINDI RESERVE WITH P700 LOADING AND OFF LOADING ALONG THE ROAD ,TURN RIGHT WITH D1702 TO NJOMELWANE RESERVE LOADING AND OFF
LOADING ALONG THE ROAD AND TURN BACK TO P700 PROCEED AND PASS NHLUNGWANE HIGH SCHOOL TURN LEFT TO ZILULWANE RESERVE
LOADING ALONG THE ROAD AND BACK TO P700 PROCEED AND TURN RIGHT WITH D1733 TO NOULWANE RESERVE LOADING AND OFF
LOADING ALONG THE ROAD AND BACK TO P700 PROCEED AND TURN LEFT WITH HLUSHWANA PRIMARY SCHOOL TO BHEKIMBAZO RESERVE AND
BACK TO ULUNDI-PLAZA TAXI RANK USING THE SAME ROUTE. 12.14

12.15 KZPRERC2797716 - ULUNDI TO OKHUKHO (LOCAL)

BACK TO ULUNDI-PLAZA TAXI RANK USING THE SAME ROUTE

FROM ULUNDI PLAZA TAXI RANK TURN RIGHT TO JOIN PRINCESS MAGOGO STREET, AND TURN LEFT TO JOIN KING DINIZULU HIGHWAY AND TURN LEFT TO KING CETSHWAYO\P700 PASS MGABABA RESERVE LOADING AND OFF LOADING ALONG THE ROAD PROCEED TO OKHUKHO MINE AND TURN BACK TO ULUNDI PLAZA TAXI RANK USING THE SAME ROUTE.

12.16

KZPRERC2797765 - ULUNDI TO DUMANENI (LOCAL) FROM ULUNDI PLAZA TAXI RANK TURN RIGHT TO JOIN PRINCESS MAGOGO STREET AND TURN LEFT TO KING CETSHWAYO\P700 AND TURN RIGHT TO DUMANENI RESERVE LOADING AND OFF LOADING ALONG THE ROAD PASS TSHENILOLWAZI SCHOOL PROCEED TO DUMANENI AND PASS KWAMAYISE STORE AND PROCEED TO EKUJULENI SCHOOL AND TURN BACK TO ULUNDI-PLAZA TAXI RANK USING THE SAME ROUTE

KZPRERC2797814 - ULUNDI TO HLOPHEKHULU (LOCAL) 12.17

FROM ULUNDI-PLAZA TAXI RANK TURN RIGHT TO PRINCESS MAGOGO STREET AND TURN LEFT TO KING DINIZULU HIGHWAY AND TURN LEFT TO KING CETSHWAYO AND TURN LEFT WITH D1700 PROCEED TO HLOPHEKHULU TURN RIGHT TO D1715 PASS KWAGIJIMA STORE AND TURN BACK AND TURN BACK AND TURN BACK AT HLOPHEKHULU RESERVE AND TURN BACK TO ULUNDI-PLAZA TAXI RANK USING THE SAME ROUTE.

12.18

KZPRERC2797863 - ULUNDI TO KWACEZA (LOCAL)
FROM ULUNDI PLAZA TAXI RANK ASSOCIATION TURN RIGHT TO JOIN PRINCESS MAGOGO STREET AND TURN RIGHT TO JOIN KING DINUZULU
HIGHWAY PROCEED TO JOIN P522,PROCEED TO MADAKA RESERVE LOADING AND OFF LOADING ALONG THE ROAD, PROCEED TO NDINDE RESERVE
LOADING AND OFF LOADING ALONG THE ROAD, PROCEED TO MAME RESERVE, LOADING AND OFF LOADING ALONG THE ROAD PROCEED WITH
P52/R66 AND TURN LEFT WITH P487 TO KWACEZA PROCEED TO PHANGODE RESERVE LOADING AND OFF LOADIND ALONG THE ROAD, PROCEED
TO EZIMFABENI RESERVE LOADING AND OFF LOADING ALONG THE ROAD, PROCEED ROAD, PROCEED TO DAMBA RESERVE LOADING AND OFF LOADING ALONG THE ROAD, PROCEED TO MILONGA RESERVE LOADING AND OFF LOADING AND HOSPITAL AND TURN BACK TO CEZA HOSPITAL, PROCEED TO MPHONGOZINI SCHOOL LOADING AND OFF LOADING ALONG THE ROAD AND BACK TO ULUNDI PLAZA TAXI RANK USING THE SAME ROUTE.

12.19

KZPRERC2797912 - ULUNDI TO ISITETEMUN IDLEBE (LOCAL)
FROM ULUNDI-TAXI RANK AND TURN RIGHT TO JOIN PRINCESS MAGOGO STREET AND TURN RIGHT TO JOIN KING DINIZULU HIGHWAY AND TURN
LEFT TO JOIN P244 AND PROCEED PASS NKONJENI AREA, AND PROCEED TO MHLAHLANE RESERVE AND TURN RIGHT TO JOIN P704 PROCEED TO
KWAMAHLEZA RESERVE AND TURN RIGHT TO JOIN 2292, PROCEED TO GOQO RESERVE, PROCEED TO KWANGENETSHENI RESERVE AND TURN BACK
TO JOIN P704, PROCEED AND PASS IDLEBE STORE AND TURN RIGHT TO D1718, PASS IDLEBE SCHOOL AND TURN RIGHT WITH 2293 PROCEED TO
OGODWENI RESERVE PROCEED TO D1718 AND TURN RIGHT WITH P704 PASS MWELASE PRIMARY SCHOOL PROCEED TO MLOVU RESERVE AND
TURN BACK WITH P704 AND TURN RIGHT WITH D1719 TO ISITETEMU RESERVE LOADING AND OFF LOADING ALONG THE ROAD AND TURN BACK TO
ULUNDI -PLAZA TAXI RANK USING THE SAME ROUTE.

12.20 KZPRERC2797961 - ULUNDI TO OSUTHU (LOCAL)

TO FROM ULUNDI PLAZA TAXI RANK TURN RIGHT TO JOIN PRINCESS MAGOGO STREET AND TURN RIGHT TO JOIN KING DINIZULU HIGHWAY PROCEED TO P522 PASS NDINDE RESERVE PROCEED PASS KWAMAME TURN LEFT WITH D1820 TO OSUTU RESERVE LOADING AND OFF LOADING ALONG THE ROAD PROCEED PASS SONKESHANA PRIMARY SCHOOL LOADING AND OFF LOADING ALONG THE ROAD ,PROCEED AND PASS OSUTHU SCHOOL LOADING AND OFF LOADING ALONG THE ROAD PROCEED AND PASS QUEEN KAMSWELI SCHOOL LOADING AND OFF LOADING ALONG THE ROAD AND PROCEED TO OSUTHU TAXI RANK LOADING AND OFF LOADING ALONG THE ROAD AND TURN BACK TO ULUNDI PLAZA TAXI RANK USING THE SAME ROUTE

12.21

KZPRERC2798010 - ULUNDI TO ESIGODIPHOLA (LOCAL)
FROM ULUNDI PLAZA TAXI RANK AND TURN RIGHT TO JOIN PRINCESS MAGOGO STREET AND TURN LEFT TO JOIN KING DINIZULU HIGHWAY AND
TURN RIGHT TO JOIN R34 LOADING AND OFF LOADING ALONG THE ROAD PROCEED AND PASS MAKHOSINI RESERVE AND TURN RIGHT TO
LANDULWAZI PRIMARY SCHOOL AND PROCEED TO ESIGODIPHOLA RESERVE LOADING AND OFF LOADING ALONG THE ROAD, PROCEED AND PASS
LANDULWAZI PRIMARY SCHOOL LOADING AND OFF LOADING ALONG THE ROAD AND TURN BACK TO ULUNDI PLAZA TAXI RANK USING THE SAME ROUTE DETAILED

KZPRERC2798059 - ULUNDI TO DENNY DALTON (LOCAL) FROM ULUNDI PLAZA TAXI RANK AND TURN RIGHT TO JOIN PRINCESS MAGOGO STREET AND TURN LEFT TO JOIN KING DINIZULU HIGHWAY PROCEED TO ULUNDI 19 WITH P52 AND TURN HIGHT TO JOIN PHINCESS MAGGIGS STREET AND TURN LEFT TO JOIN KING DINIZULU HIGHWAY
PROCEED TO ULUNDI 19 WITH P52 AND TURN RIGHT TO JOIN R34, PROCEED TO EMAKHOSINI RESERVE LOADING AND OFF LOADING ALLONG THE
PROCEED AND CROSS MAPHOMA BRIDGE PASS MPOFAZANA CRÈCHE PROCEED TO P47 AND TURN RIGHT TO DENNY DALTON PASS MDUMEZWENI
STORE LOADING AND OFF LOADING ALONG THE ROAD PROCEED AND TURN RIGHT WITH PASS BUHLEBELANGA SCHOOL LOADING AND OFF
LOADING ALONG THE ROAD AND TURN LEFT PASS MPUNGAMHLOPHE POLICE STATION LOADING AND OFF LOADING ALONG THE ROAD PASS
PENTECOSTAL CHURCH LOADING AND OFF LOADING ALONG THE ROAD PROCEED WITH D 3142 LOADING AND OFF LOADING ALONG THE ROAD AND TURN LEFT WITH D 3144 PROCEED TO EZIBOMVU RESERVE AND TURN BACK TO ULUNDI-PLAZA TAXI RANK USING THE SAME ROUTE

12.23

KZPRERC2798108 - ULUNDI TO BABANANGO (LOCAL DISTANCE)
FROM ULUNDI – PLAZA TAXI RANK AND TURN RIGHT TO JOIN PRINCESS MAGOGO STREET AND TURN LEFT TO JOIN KING DINIZULU HIGHWAY, AND
PROCEED TO ULUNDI 19 WITH R 66 TO JOIN R34 PASS EMAKHOSINI RESERVE AND TURN LEFT TO BABANANGO RESERVE WITH P432 LOADING AND
OFF LOADING ALONG THE ROAD PROCEED WITH P432 TO BABANAGO PASS KONINGSDAL FARM PROCEED AND CROSS MPEMBENI BRIDGE
PROCEED TO P250,LOADING AND OFF LOADING ALONG THE ROAD TURN RIGHT TO JOIN P48 PROCEED TO BABANANGO LOADING AND OFF LOADING ALONG THE ROAD, PASS BABANANGO VILLAGE PROCEED TO BABANANGO TAXI RANK AND TURN BACK TO ULUNDI -PLAZA TAXI RANK USING THE

KZPRERC2798157 - ULUNDI VIA KWACEZA TO VRYHEID (LONG DISTANCE) 12.24

FROM ULUNDI-PLAZA TAXI RANK TURN RIGHT TO JOIN PRINCESS MAGOGO STREET AND TURN RIGHT TO JOIN KING DINIZULU HIGHWAY PROCEED TO JOIN P522, PROCEED TO MADAKA RESERVE LOADING AND OFF LOADING ALONG THE ROAD, PROCEED TO NDINDE RESERVE LOADING AND OFF LOADING ALONG THE ROAD, PROCEED TO MAME RESERVE, LOADING AND OFF LOADING ALONG THE ROAD PROCEED WITH P522\ R66 AND TURN LOADING ALONG THE HOAD, PROCEED TO MAME RESERVE, LOADING AND OFF LOADING ALONG THE HOAD PROCEED WITH PS221 466 AND TURN LEFT TO KWA-CEZA PROCEED TO PHANGODE RESERVE, LOADING AND OFF LOADING ALONG THE ROAD, PROCEED TO EZIMFABENI RESERVE, LOADING AND OFF LOADING ALONG THE ROAD, PROCEED TO DAMBA RESERVE LOADING ALONG THE ROAD, PROCEED TO DAMBA RESERVE LOADING AND OFF LOADING ALONG THE ROAD, PROCEED TO NHLONGA RESERVE LOADING AND OFF LOADING ALONG THE ROAD, PROCEED TO KWA-BRUSH RESERVE LOADING AND OFF LOADING AND TURN BACK TO KWADUVELA USING THE SAME ROUTE.

12.25



12.26	KZPRERC2798304 - ULUNDI TO DUNDEE (LONG DISTANCE) FROM ULUNDI TAXI RANK TURN RIGHT TO JOIN PRINCESS MAGOGO AND TURN LEFT TO JOIN KING DINIZULU HIGHWAY JOIN R66, PROCEED TO ULUNDI19 AND TURN RIGHT TO JOIN R34 PROCEED AND TURN LEFT TO JOIN R33, TURN LEFT AND PROCEED WITH R33 TO DUNDEE AND TURN RIGHT TAXI RANK. OFFLOAD AND LOAD PASSENGERS BACK TO ULUNDI USING THE SAME ROUTE.
12.27	KZPRERC2798353 - ULUNDI TO NEWCASTLE (LONG DISTANCE) FROM ULUNDI PLAZA TAXI RANK TURN RIGHT TO JOIN PRINCESS MAGOGO TURN LEFT TO JOIN KING DINUZULU HIGHWAY JOIN R66 TURN RIGHT TO JOIN R34 PROCEED AND TURN LEFT TO JOIN R 33 AND TURN LEFT PROCEED AND TURN RIGHT AT BLOOD RIVER INTERSECTION, PROCEED TURN LEFT TO JOIN P483 TURN LEFT TO JOIN N11 TURN RIGHT TO JOIN ALLEN STREET JOIN MURCHISON STREET AND TURN TO NEWCASTLE TAXI RANK USING VOORTREKKER STREET DROP PASSENGERS, PICK UP PASSENGERS AND RETURN TO ULUNDI USING THE SAME ROUTE.
12.28	KZPRERC2798402 - ULUNDI TO LADYSMITH (LONG DISTANCE) FROM ULUNDI TAXI RANK TURN RIGHT TO JOIN PRINCESS MAGOGO STREET, TURN LEFT TO JOIN KING DINUZULU HIGHWAY, PROCEED TO ULUNDI 19 TURN RIGHT TO JOIN R34, PROCEED TO R39, PROCEED TO DUNDEE PROCEED TO R602, PROCEED TO N11 BECOMING NEWCASTLE ROAD, PROCEED TO LADYSMITH TAXI RANK ON QUEEN STREET OFF LOADING AND LOADING AND BACK TO ULUNDI USING THE SAME ROUTE.
12.29	KZPRERC2798206 - ULUNDI VIA KWADUVELA TO JOHANNESBURG (LONG DISTANCE) FROM ULUNDI TAXI RANK TURN RIGHT TO JOIN PRINCESS MAGOGO STREET AND TURN RIGHT TO JOIN KING DINIZULU HIGHWAY AND TURN LEFT TO JOIN PS22 PROCEED TO MADAKA RESERVE, PROCEED TO MAME RESERVE, PROCEED WITH P522NR66 AND TURN LEFT TO P487 TO KWACEZA PROCEED TO PHANGODE RESERVE, PROCEED TO EZIMFABENI RESERVE, PROCEED TO DLABANE RESERVE PROCEED, TO DAMBA RESERVE PROCEED TO NHLONGA RESERVE, PROCEED TO MADUVELA RESERVE PROCEED TO HULASIZWEVECZA HOSPITAL, PROCEED TO MHONGOZINI SCHOOL PROCEED TO TO KWADUVELA LOADING PROCEED TO P487, TURN RIGHT TO JOIN R34, AND TURN RIGHT TOWARDS VRYHEID, AND TURN LEFT TO JOIN R33 TURN RIGHT PROCEED TO JOIN N11 PROCEED TO VOLKRUST PROCEED TO DR3, PROCEED TO M3, PROCEED TO M29 PROCEED TO JOIN R15SIK STREET PROCEED TO PARK CITY RANK, LOADING AND OFF LOADING ALONG THE ROAD AND TURN BACK TO ULUNDI USING ETHE SAME ROUTE.



LGKZNG33-2022-NOV

1)	Application Number: APP0142965	2)	Gazette Number: LGKZNG33-2022-NOV
3)	Applicant: B KHUMALO ID NO. 5203025545083	4)	Applicant Address: P.O. BOX 10034
	Association: MAHLABATHINI-ULUNDI TRANS. ASSOCIATION		ULUNDI
5)	Existing Licence Holder: NOT APPLICABLE ID NO. NOT APPLICABLE	6)	3838 Existing Licence Holder Address: NOT APPLICABLE
7)	Type of application: ADD AUTHORISATIONS/ROUTES	8)	Operating Licence Number: LGKZN0803001407
9)	Vehicle Type: MINIBUS	10)	1 X 14 (SEATED) + 0 (STANDING)
11)	Region: ZULULAND		
12.1	KZPRERC2797030 - ULUNDI TO MABEDLANA (LOCAL) FROM ULUNDI PLAZA TAXI RANK TURN RIGHT TO JOIN PRINCESS MAGOGO GUMEDE STREET WHICH BECOMES UMKHULUTSHANE STREET AND TURN LOADING AND OFFLOADING ALONG THE ROAD, TURN RIGHT ON THE RESE OFFLOADING ALONG THE ROAD AND TURN BACK TO ULUNDI PLAZA TAXI F	TO JOIN	P734 ROAD TO NDLOVANE HIGH SCHOOL ROAD.GO STRAIGHT, ANKS TOWARDS MHLAHLANE RESERVE LOADING AND
12.2	KZPRERC2797079 - ULUNDI TO MKHAZANA (LOCAL) FROM ULUNDI PLAZA TAXI RANK TURN RIGHT TO JOIN PRINCESS MAGOGO LOADING ALONG THE ROAD STRAIGHT AND PASS MAQHINGA HIGH SCHOO BACK TOWARDS WHITE UMFOLOZI BRIDGE TOWARDS KWAMJIBHA RESER' ROUTE.	DL TURN I	RIGHT TOWARDS GODLUMKHONTO PRIMARY SCHOOL AND TURN
12.3	KZPRERC2797128 - ULUNDI TO UNIT A (LOCAL) FROM ULUNDI PLAZA TAXI RANK TURN RIGHT TO JOIN PRINCESS MAGOGO MNYAMANA ROAD TURN LEFT TO JOIN MFOLOZI STREET AND TURN BACK		
12.4	KZPRERC2797177 - ULUNDI TO UNIT C & D (LOCAL) FROM ULUNDI PLAZA TAXI RANK TURN RIGHT TO JOIN PRINCESS MAGOGO PASS UNIT C LOADING AND OFF LOADING ALONG THE ROAD PASS, PRINCE SECTION D AND TURN LEFT TO JOIN DR. DENNIS MADIDE STREET PROCEE THE ROAD TURN RIGHT TO JON F.T MDLALOSE STREET LOADING AND OFF USING THE SAME ROUTE.	E DABULA	AMANZI SCHOOL TURN RIGHT TO JOIN KING SHAKA STREET TO EMTHONJANENI STREET LOADING AND OFF LOADING ALONG
12.5	KZPRERC2797226 - ULUNDI TO MASHONA (LOCAL) FROM ULUNDI PLAZA TAXI RANK TURN RIGHT TO JOIN PRINCESS MAGOGC LOADING ALONG THE ROAD, PASS MAHLABATHINI PRIMARY SCHOOL TURN PROCEED TO ST. FRANCIS HOSPITAL AND TURN BACK TO ULUNDI PLAZA T	N RIGHT	TO JOIN P702 LOADING AND OFF LOADING ALONG THE ROAD
12.6	KZPRERC2797275 - ULUNDI TO NKONJENI (LOCAL) FROM ULUNDI PLAZA TAXI RANK TURN RIGHT TO JOIN PRINCESS MAGOGO JOIN P244/MAYIWANE-MASHONA JUNCTION TURN RIGHT WITH D1721 TO N PROCEED TO KWAPHINDANGENE RESERVE LOADING AND OFF LOADING A LOADING ALONG THE ROAD, PROCEED WITH D1717 TO VEZUNYAWO AND RANK USING THE SAME ROUTE.	KONJENI LONG TH	HOSPITAL LOADING AND OFF LOADING ALONG THE ROAD IE ROAD, PROCEED TO KWANGILAZI STORE LOADING AND OFF
12.7	KZPRERC2797324 - ULUNDI TO NHLAZATSHE (LOCAL) FROM ULUNDI PLAZA TAXI RANK TURN RIGHT TO JOIN PRINCESS MAGOGC LEFT WITH P244 PROCEED TO MHLAHLANE RESERVE LOADING AND OFF L NHLAZATSHE RESERVE LOADING AND OFF LOADING ALONG THE ROAD AN	OADING A	ALONG THE ROAD, PASS THWASANE HIGH SCHOOL PROCEED TO
12.8	KZPRERC2797373 - ULUNDI TO XOLO \ LOMO (LOCAL) FROM ULUNDI PLAZA TAXI RANK TURN RIGHT TO JOIN PRINCESS MAGOGG RIGHT TO JOIN P702 PROCEED AND PASS MASHONA, PASS ST FRANSIS, P. ROAD AND PROCEED TO XOLO LOADING AND OFF LOADING ALONG THE F ALONG THE ROAD AND TURN LEFT TO XASANA RESERVE LOADING AND OI LOMO RESERVE LOADING AND OFF LOADING ALONG THE ROAD ,PROCEEL PROCEED WITH P702 AND PASS LOMO CLINIC LOADING AND OFF LOADING WITHP702 LOADING AND OFF LOADING ALONG THE ROAD AND TURN BACI	ASS KWA ROAD PR FF LOADI D TO ISIP G ALONG	.VUTHELA RESERVE, LOADING AND OFF LOADING ALONG THE OCEED TO ISPHIVA RESERVELOMO LOADING AND OFF LOADING NG ALONG THE ROAD.AND TURN BACK TO P702 PROCEED TO HIVA RESERVE LOADING AND OFF LOADING ALONG THE ROAD THE ROAD AND PASS MTHUNZIWOXOLO SCHOOL PROCEED
12.9	KZPRERC2797422 - ULUNDI TO NTANDAKUWELA (LOCAL). FROM ULUNDI PLAZA TAXI RANK TURN RIGHT TO JOIN PRINCESS MAGOGO RIGHT TO JOIN P702 AND PROCEED TO NTANDAKUWELA RESERVE LOADIN RESERVE LOADING AND OFF LOADING ALONG THE ROAD, PROCEED TO SX ALONG THE ROAD AND TURN BACK TO ULUNDI –PLAZA TAXI RANK USING	NG AND C ANGOYAI	OFF LOADING ALONG THE ROAD, PROCEED TO MANEKWANE NE RESERVE LOADING AND OFF LOADING AND OFF LOADING
12.10	KZPRERC2797471 - ULUNDI TO WELA (LOCAL) FROM ULUNDI-PLAZA TAXI RANK TURN RIGHT TO JOIN PRINCESS MAGOOD WITH P702 AND TURN RIGHT TO WELA RESERVE LOADING AND OFF LOADI WITH SAME ROUTE TO ULUNDI-PLAZA TAXI RANK.		
12.11	KZPRERC2797520 - ULUNDI TO ZONDELA (LOCAL) FROM ULUNDI – PLAZA TAXI RANK TURN LEFT TO JOIN PRINCESS MAGOGO JOIN KING MPANDE STREET, PASS KING MAGEBA PUBLIC SCHOOL AND BA		
12.12	KZPRERC2797569 - ULUNDI TO THOKOZA (LOCAL) FROM ULUNDI – PLAZA TAXI RANK TURN RIGHT TO JOIN PRINCESS MAGOO KING CETSHWAYO HIGHWAY\P700 TURN RIGHT TOWARDS THENGISANGAY LOADING ALONG THE ROAD PROCEED TO THOKOZA RESERVE AND RETUR	YE PRIMA	RY SCHOOL AND PASS THOKOZA STORE LOADING AND OFF
12.13	KZPRERC2797618 - ULUNDI TO EZIHLABENI (LOCAL) FROM ULUNDI-PLAZA TAXI RANK TURN RIGHT TO JOIN PRINCESS MAGOGO JOIN KING CETSHWAYO\P700 PASS ONDINI MUSEUM TURN LEFT TO NDAYI ULUNDI PLAZA TAXI RANK WITH SAME ROUTE.		



LGKZNG33-2022-NOV

REGION: ALL

12.14

KZPRERC2797667 - ULUNDI TO NHLUNGWANE (LOCAL)
FROM ULUNDI - PLAZA TAXI RANK TURN RIGHT TO JOIN PRINCESS MAGOGO AND TURN LEFT TO JOIN KING CETSHWAYO HIGHWAY \P700 PASS
NQUNQE PRIMARY SCHOOL, PASS MLABA TRIBAL AUTHORITY SCHOOL, TURN LEFT TO NTILINGWE RESERVE LOADING AND OFF LOADING ALONG
THE ROAD AND TURN BACK TO P700 TURN LEFT TO KWATHUTHU, PROCEED TO NKONJANE LOADING AND OFF LOADING ALONG THE ROAD, AND
TURN BACK TO P700, TURN LEFT TO NTABANKULU RESERVE LOADING AND OFF LOADING ALONG THE ROAD. TURN BACK TO P700 PROCEED TO
DINDI RESERVE WITH P700 LOADING AND OFF LOADING ALONG THE ROAD, TURN RIGHT WITH D1702 TO NJOMELWANE RESERVE LOADING AND OFF
LOADING ALONG THE ROAD AND TURN BACK TO P700 PROCEED AND PASS NHLUNGWANE HIGH SCHOOL TURN LEFT TO ZILULWANE RESERVE
LOADING ALONG THE ROAD AND BACK TO P700 PROCEED AND TURN RIGHT WITH D1733 TO NOULWANE RESERVE LOADING AND OFF
LOADING ALONG THE ROAD AND BACK TO P700 PROCEED AND TURN LEFT WITH HLUSHWANA PRIMARY SCHOOL TO BHEKIMBAZO RESERVE AND
BACK TO ULUNDI-PLAZA TAXI RANK USING THE SAME ROUTE. BACK TO ULUNDI-PLAZA TAXI RANK USING THE SAME ROUTE

12.15 KZPRERC2797716 - ULUNDI TO OKHUKHO (LOCAL)

FROM ULUNDI PLAZA TAXI RANK TURN RIGHT TO JOIN PRINCESS MAGOGO STREET, AND TURN LEFT TO JOIN KING DINIZULU HIGHWAY AND TURN LEFT TO KING CETSHWAYO\P700 PASS MGABABA RESERVE LOADING AND OFF LOADING ALONG THE ROAD PROCEED TO OKHUKHO MINE AND TURN BACK TO ULUNDI PLAZA TAXI RANK USING THE SAME ROUTE.

12.16

KZPRERC2797765 - ULUNDI TO DUMANENI (LOCAL) FROM ULUNDI PLAZA TAXI RANK TURN RIGHT TO JOIN PRINCESS MAGOGO STREET AND TURN LEFT TO KING CETSHWAYO\P700 AND TURN RIGHT TO DUMANENI RESERVE LOADING AND OFF LOADING ALONG THE ROAD PASS TSHENILOLWAZI SCHOOL PROCEED TO DUMANENI AND PASS KWAMAYISE STORE AND PROCEED TO EKUJULENI SCHOOL AND TURN BACK TO ULUNDI-PLAZA TAXI RANK USING THE SAME ROUTE

12.17 KZPRERC2797814 - ULUNDI TO HLOPHEKHULU (LOCAL)

FROM ULUNDI-PLAZA TAXI RANK TURN RIGHT TO PRINCESS MAGOGO STREET AND TURN LEFT TO KING DINIZULU HIGHWAY AND TURN LEFT TO KING CETSHWAYO AND TURN LEFT WITH D1700 PROCEED TO HLOPHEKHULU TURN RIGHT TO D1715 PASS KWAGIJIMA STORE AND TURN BACK AND TURN BACK AND TURN BACK AT HLOPHEKHULU RESERVE AND TURN BACK TO ULUNDI-PLAZA TAXI RANK USING THE SAME ROUTE.

12.18

KZPRERC2797863 - ULUNDI TO KWACEZA (LOCAL)
FROM ULUNDI PLAZA TAXI RANK ASSOCIATION TURN RIGHT TO JOIN PRINCESS MAGOGO STREET AND TURN RIGHT TO JOIN KING DINUZULU
HIGHWAY PROCEED TO JOIN P522,PROCEED TO MADAKA RESERVE LOADING AND OFF LOADING ALONG THE ROAD, PROCEED TO NDINDE RESERVE
LOADING AND OFF LOADING ALONG THE ROAD, PROCEED TO MAME RESERVE, LOADING AND OFF LOADING ALONG THE ROAD PROCEED WITH
P52/R66 AND TURN LEFT WITH P487 TO KWACEZA PROCEED TO PHANGODE RESERVE LOADING AND OFF LOADIND ALONG THE ROAD, PROCEED
TO EZIMFABENI RESERVE LOADING AND OFF LOADING ALONG THE ROAD, PROCEED ROAD, PROCEED TO DAMBA RESERVE LOADING AND OFF LOADING ALONG THE ROAD, PROCEED TO MILONGA RESERVE LOADING AND OFF LOADING AND HOSPITAL AND TURN BACK TO CEZA HOSPITAL, PROCEED TO MPHONGOZINI SCHOOL LOADING AND OFF LOADING ALONG THE ROAD AND BACK TO ULUNDI PLAZA TAXI RANK USING THE SAME ROUTE.

12.19

KZPRERC2797912 - ULUNDI TO ISITETEMUN IDLEBE (LOCAL)
FROM ULUNDI-TAXI RANK AND TURN RIGHT TO JOIN PRINCESS MAGOGO STREET AND TURN RIGHT TO JOIN KING DINIZULU HIGHWAY AND TURN
LEFT TO JOIN P244 AND PROCEED PASS NKONJENI AREA, AND PROCEED TO MHLAHLANE RESERVE AND TURN RIGHT TO JOIN P704 PROCEED TO
KWAMAHLEZA RESERVE AND TURN RIGHT TO JOIN 2292, PROCEED TO GOQO RESERVE, PROCEED TO KWANGENETSHENI RESERVE AND TURN BACK
TO JOIN P704, PROCEED AND PASS IDLEBE STORE AND TURN RIGHT TO D1718, PASS IDLEBE SCHOOL AND TURN RIGHT WITH 2293 PROCEED TO
OGODWENI RESERVE PROCEED TO D1718 AND TURN RIGHT WITH P704 PASS MWELASE PRIMARY SCHOOL PROCEED TO MLOVU RESERVE AND
TURN BACK WITH P704 AND TURN RIGHT WITH D1719 TO ISITETEMU RESERVE LOADING AND OFF LOADING ALONG THE ROAD AND TURN BACK TO
ULUNDI -PLAZA TAXI RANK USING THE SAME ROUTE.

12.20 KZPRERC2797961 - ULUNDI TO OSUTHU (LOCAL)

TO FROM ULUNDI PLAZA TAXI RANK TURN RIGHT TO JOIN PRINCESS MAGOGO STREET AND TURN RIGHT TO JOIN KING DINIZULU HIGHWAY PROCEED TO P522 PASS NDINDE RESERVE PROCEED PASS KWAMAME TURN LEFT WITH D1820 TO OSUTU RESERVE LOADING AND OFF LOADING ALONG THE ROAD PROCEED PASS SONKESHANA PRIMARY SCHOOL LOADING AND OFF LOADING ALONG THE ROAD ,PROCEED AND PASS OSUTHU SCHOOL LOADING AND OFF LOADING ALONG THE ROAD PROCEED AND PASS QUEEN KAMSWELI SCHOOL LOADING AND OFF LOADING ALONG THE ROAD AND PROCEED TO OSUTHU TAXI RANK LOADING AND OFF LOADING ALONG THE ROAD AND TURN BACK TO ULUNDI PLAZA TAXI RANK USING THE SAME ROUTE

12.21

KZPRERC2798010 - ULUNDI TO ESIGODIPHOLA (LOCAL)
FROM ULUNDI PLAZA TAXI RANK AND TURN RIGHT TO JOIN PRINCESS MAGOGO STREET AND TURN LEFT TO JOIN KING DINIZULU HIGHWAY AND
TURN RIGHT TO JOIN R34 LOADING AND OFF LOADING ALONG THE ROAD PROCEED AND PASS MAKHOSINI RESERVE AND TURN RIGHT TO
LANDULWAZI PRIMARY SCHOOL AND PROCEED TO ESIGODIPHOLA RESERVE LOADING AND OFF LOADING ALONG THE ROAD, PROCEED AND PASS
LANDULWAZI PRIMARY SCHOOL LOADING AND OFF LOADING ALONG THE ROAD AND TURN BACK TO ULUNDI PLAZA TAXI RANK USING THE SAME ROUTE DETAILED

KZPRERC2798059 - ULUNDI TO DENNY DALTON (LOCAL) FROM ULUNDI PLAZA TAXI RANK AND TURN RIGHT TO JOIN PRINCESS MAGOGO STREET AND TURN LEFT TO JOIN KING DINIZULU HIGHWAY PROCEED TO ULUNDI 19 WITH P52 AND TURN HIGHT TO JOIN PHINCESS MAGGIGS STREET AND TURN LEFT TO JOIN KING DINIZULU HIGHWAY
PROCEED TO ULUNDI 19 WITH P52 AND TURN RIGHT TO JOIN R34, PROCEED TO EMAKHOSINI RESERVE LOADING AND OFF LOADING ALLONG THE
PROCEED AND CROSS MAPHOMA BRIDGE PASS MPOFAZANA CRÈCHE PROCEED TO P47 AND TURN RIGHT TO DENNY DALTON PASS MDUMEZWENI
STORE LOADING AND OFF LOADING ALONG THE ROAD PROCEED AND TURN RIGHT WITH PASS BUHLEBELANGA SCHOOL LOADING AND OFF
LOADING ALONG THE ROAD AND TURN LEFT PASS MPUNGAMHLOPHE POLICE STATION LOADING AND OFF LOADING ALONG THE ROAD PASS
PENTECOSTAL CHURCH LOADING AND OFF LOADING ALONG THE ROAD PROCEED WITH D 3142 LOADING AND OFF LOADING ALONG THE ROAD AND TURN LEFT WITH D 3144 PROCEED TO EZIBOMVU RESERVE AND TURN BACK TO ULUNDI-PLAZA TAXI RANK USING THE SAME ROUTE

12.23

KZPRERC2798108 - ULUNDI TO BABANANGO (LOCAL DISTANCE)
FROM ULUNDI – PLAZA TAXI RANK AND TURN RIGHT TO JOIN PRINCESS MAGOGO STREET AND TURN LEFT TO JOIN KING DINIZULU HIGHWAY, AND
PROCEED TO ULUNDI 19 WITH R 66 TO JOIN R34 PASS EMAKHOSINI RESERVE AND TURN LEFT TO BABANANGO RESERVE WITH P432 LOADING AND
OFF LOADING ALONG THE ROAD PROCEED WITH P432 TO BABANAGO PASS KONINGSDAL FARM PROCEED AND CROSS MPEMBENI BRIDGE
PROCEED TO P250,LOADING AND OFF LOADING ALONG THE ROAD TURN RIGHT TO JOIN P48 PROCEED TO BABANANGO LOADING AND OFF LOADING ALONG THE ROAD, PASS BABANANGO VILLAGE PROCEED TO BABANANGO TAXI RANK AND TURN BACK TO ULUNDI -PLAZA TAXI RANK USING THE

KZPRERC2798157 - ULUNDI VIA KWACEZA TO VRYHEID (LONG DISTANCE) 12.24

FROM ULUNDI-PLAZA TAXI RANK TURN RIGHT TO JOIN PRINCESS MAGOGO STREET AND TURN RIGHT TO JOIN KING DINIZULU HIGHWAY PROCEED TO JOIN P522, PROCEED TO MADAKA RESERVE LOADING AND OFF LOADING ALONG THE ROAD, PROCEED TO NDINDE RESERVE LOADING AND OFF LOADING ALONG THE ROAD, PROCEED TO MAME RESERVE, LOADING AND OFF LOADING ALONG THE ROAD PROCEED WITH P522\ R66 AND TURN LOADING ALONG THE HOAD, PROCEED TO MAME RESERVE, LOADING AND OFF LOADING ALONG THE HOAD PROCEED WITH PS221 466 AND TURN LEFT TO KWA-CEZA PROCEED TO PHANGODE RESERVE, LOADING AND OFF LOADING ALONG THE ROAD, PROCEED TO EZIMFABENI RESERVE, LOADING AND OFF LOADING ALONG THE ROAD, PROCEED TO DAMBA RESERVE LOADING ALONG THE ROAD, PROCEED TO DAMBA RESERVE LOADING AND OFF LOADING ALONG THE ROAD, PROCEED TO NHLONGA RESERVE LOADING AND OFF LOADING ALONG THE ROAD, PROCEED TO KWA-BRUSH RESERVE LOADING AND OFF LOADING AND TURN BACK TO KWADUVELA USING THE SAME ROUTE.

12.25



12.26	KZPRERC2798304 - ULUNDI TO DUNDEE (LONG DISTANCE) FROM ULUNDI TAXI RANK TURN RIGHT TO JOIN PRINCESS MAGOGO AND TURN LEFT TO JOIN KING DINIZULU HIGHWAY JOIN R66, PROCEED TO ULUNDII9 AND TURN RIGHT TO JOIN R34 PROCEED AND TURN LEFT TO JOIN R33, TURN LEFT AND PROCEED WITH R33 TO DUNDEE AND TURN RIGHT TAXI RANK. OFFLOAD AND LOAD PASSENGERS BACK TO ULUNDI USING THE SAME ROUTE.	
12.27	KZPRERC2798353 - ULUNDI TO NEWCASTLE (LONG DISTANCE) FROM ULUNDI PLAZA TAXI RANK TURN RIGHT TO JOIN PRINCESS MAGOGO TURN LEFT TO JOIN KING DINUZULU HIGHWAY JOIN R66 TURN RIGHT TO JOIN R34 PROCEED AND TURN LEFT TO JOIN R 33 AND TURN LEFT PROCEED AND TURN RIGHT AT BLOOD RIVER INTERSECTION, PROCEED TURN LEFT TO JOIN P483 TURN LEFT TO JOIN N11 TURN RIGHT TO JOIN ALLEN STREET JOIN MURCHISON STREET AND TURN TO NEWCASTLE TAXI RANK USING VOORTREKKER STREET DROP PASSENGERS, PICK UP PASSENGERS AND RETURN TO ULUNDI USING THE SAME ROUTE.	
12.28	KZPRERC2798402 - ULUNDI TO LADYSMITH (LONG DISTANCE) FROM ULUNDI TAXI RANK TURN RIGHT TO JOIN PRINCESS MAGOGO STREET, TURN LEFT TO JOIN KING DINUZULU HIGHWAY, PROCEED TO ULUNDI 19 TURN RIGHT TO JOIN R34, PROCEED TO R33, PROCEED TO DUNDEE PROCEED TO R602, PROCEED TO N11 BECOMING NEWCASTLE ROAD, PROCEED TO LADYSMITH TAXI RANK ON QUEEN STREET OFF LOADING AND LOADING AND BACK TO ULUNDI USING THE SAME ROUTE.	
12.29	KZPRERC2798206 - ULUNDI VIA KWADUVELA TO JOHANNESBURG (LONG DISTANCE) FROM ULUNDI TAXI RANK TURN RIGHT TO JOIN PRINCESS MAGOGO STREET AND TURN RIGHT TO JOIN KING DINIZULU HIGHWAY AND TURN LEFT TO JOIN P522 PROCEED TO MADAKA RESERVE, PROCEED TO MAME RESERVE, PROCEED WITH P522YR66 AND TURN LEFT TO P487 TO KWACEZA PROCEED TO PHANGODE RESERVE, PROCEED TO EZIMFABENI RESERVE, PROCEED TO DLABANE RESERVE PROCEED, TO DAMBA RESERVE PROCEED TO NHLONGA RESERVE, PROCEED TO KWABRUSH RESERVE, TURN WITH D1722 TO RESERVE, PROCEED TO KWADUVELA RESERVE PROCEED TO THULASIZWEVCEZA HOSPITAL, PROCEED TO MHONGOZINI SCHOOL PROCEED TO WADUVELA LOADING PROCEED TO P487, TURN RIGHT TO JOIN R34, AND TURN RIGHT TOWARDS VRYHEID, AND TURN LEFT TO JOIN R33 TURN RIGHT PROCEED TO JOIN N11 PROCEED TO VOLKRUST PROCEED TO R23, PROCEED TO N3, PROCEED TO M2 PROCEED TO JOIN RISSIK STREET PROCEED TO PARK CITY RANK, LOADING AND LOFE LOADING ALONG THE ROAD AND TURN BACK TO ILLUNDI LUSING THE SAME ROUTE.	



LGKZNG33-2022-NOV

1)	Application Number: APP0142966	2)	Gazette Number: LGKZNG33-2022-NOV
3)	Applicant: NPG KHUMALO ID NO. 8101115539080 Association: MAHLABATHINI-ULUNDI TRANS. ASSOCIATION	4)	Applicant Address: P O BOX 10034 ULUNDI 3838
5)	Existing Licence Holder: NOT APPLICABLE ID NO. NOT APPLICABLE	6)	Existing Licence Holder Address: NOT APPLICABLE
7)	Type of application: ADD AUTHORISATIONS/ROUTES	8)	Operating Licence Number: LGKZN0803000571
9)	Vehicle Type: MINIBUS	10)	1 X 15 (SEATED) + 0 (STANDING)
11)	Region: ZULULAND		
12.1	KZPRERC2797030 - ULUNDI TO MABEDLANA (LOCAL) FROM ULUNDI PLAZA TAXI RANK TURN RIGHT TO JOIN PRINCESS MAGOGO GUMEDE STREET WHICH BECOMES UMKHULUTSHANE STREET AND TURN LOADING AND OFFLOADING ALONG THE ROAD, TURN RIGHT ON THE RESERVICTION OF THE ROAD AND TURN BACK TO ULUNDI PLAZA TAXI R	TO JOIN RVOIR TA	P734 ROAD TO NDLOVANE HIGH SCHOOL ROAD.GO STRAIGHT, ANKS TOWARDS MHLAHLANE RESERVE LOADING AND
12.2	KZPRERC2797079 - ULUNDI TO MKHAZANA (LOCAL) FROM ULUNDI PLAZA TAXI RANK TURN RIGHT TO JOIN PRINCESS MAGOGO LOADING ALONG THE ROAD STRAIGHT AND PASS MAQHINGA HIGH SCHOOI BACK TOWARDS WHITE UMFOLOZI BRIDGE TOWARDS KWAMJIBHA RESERV ROUTE.	L TURN I	RIGHT TOWARDS GODLUMKHONTO PRIMARY SCHOOL AND TURN
12.3	KZPRERC2797128 - ULUNDI TO UNIT A (LOCAL) FROM ULUNDI PLAZA TAXI RANK TURN RIGHT TO JOIN PRINCESS MAGOGO MNYAMANA ROAD TURN LEFT TO JOIN MFOLOZI STREET AND TURN BACK 1		
12.4	KZPRERC2797177 - ULUNDI TO UNIT C & D (LOCAL) FROM ULUNDI PLAZA TAXI RANK TURN RIGHT TO JOIN PRINCESS MAGOGO PASS UNIT C LOADING AND OFF LOADING ALONG THE ROAD PASS, PRINCE SECTION D AND TURN LEFT TO JOIN DR. DENNIS MADIDE STREET PROCEEI THE ROAD TURN RIGHT TO JON F.T MDLALOSE STREET LOADING AND OFF USING THE SAME ROUTE.	DABULA DING TO	AMANZI SCHOOL TURN RIGHT TO JOIN KING SHAKA STREET TO EMTHONJANENI STREET LOADING AND OFF LOADING ALONG
12.5	KZPRERC2797226 - ULUNDI TO MASHONA (LOCAL) FROM ULUNDI PLAZA TAXI RANK TURN RIGHT TO JOIN PRINCESS MAGOGO LOADING ALONG THE ROAD, PASS MAHLABATHINI PRIMARY SCHOOL TURN PROCEED TO ST. FRANCIS HOSPITAL AND TURN BACK TO ULUNDI PLAZA TA	RIGHT	TO JOIN P702 LOADING AND OFF LOADING ALONG THE ROAD
12.6	KZPRERC2797275 - ULUNDI TO NKONJENI (LOCAL) FROM ULUNDI PLAZA TAXI RANK TURN RIGHT TO JOIN PRINCESS MAGOGO JOIN P244/MAYIWANE-MASHONA JUNCTION TURN RIGHT WITH D1721 TO NK PROCEED TO KWAPHINDANGENE RESERVE LOADING AND OFF LOADING AL LOADING ALONG THE ROAD, PROCEED WITH D1717 TO VEZUNYAWO AND RANK USING THE SAME ROUTE.	ONJENI ONG TH	HOSPITAL LOADING AND OFF LOADING ALONG THE ROAD HE ROAD, PROCEED TO KWANGILAZI STORE LOADING AND OFF
12.7	KZPRERC2797324 - ULUNDI TO NHLAZATSHE (LOCAL) FROM ULUNDI PLAZA TAXI RANK TURN RIGHT TO JOIN PRINCESS MAGOGO LEFT WITH P244 PROCEED TO MHLAHLANE RESERVE LOADING AND OFF LO NHLAZATSHE RESERVE LOADING AND OFF LOADING ALONG THE ROAD ANI	ADING A	ALONG THE ROAD, PASS THWASANE HIGH SCHOOL PROCEED TO
12.8	KZPRERC2797373 - ULUNDI TO XOLO \ LOMO (LOCAL) FROM ULUNDI PLAZA TAXI RANK TURN RIGHT TO JOIN PRINCESS MAGGOG RIGHT TO JOIN P702 PROCEED AND PASS MASHONA, PASS ST FRANSIS, PA ROAD AND PROCEED TO XOLO LOADING AND OFF LOADING ALONG THE RI ALONG THE ROAD AND TURN LEFT TO XASANA RESERVE LOADING AND OF LOMO RESERVE LOADING AND OFF LOADING ALONG THE ROAD, PROCEED PROCEED WITH P702 AND PASS LOMO CLINIC LOADING AND OFF LOADING WITHP702 LOADING AND OFF LOADING ALONG THE ROAD AND TURN BACK	SS KWA DAD PR F LOADI TO ISIPI ALONG	IVUTHELA RESERVE, LOADING AND OFF LOADING ALONG THE OCEED TO ISPHIVA RESERVELLOMO LOADING AND OFF LOADING NG ALONG THE ROAD.AND TURN BACK TO P702 PROCEED TO HIVA RESERVE LOADING AND OFF LOADING ALONG THE ROAD THE ROAD AND PASS MTHUNZIWOXOLO SCHOOL PROCEED
12.9	KZPRERC2797422 - ULUNDI TO NTANDAKUWELA (LOCAL). FROM ULUNDI PLAZA TAXI RANK TURN RIGHT TO JOIN PRINCESS MAGOGO RIGHT TO JOIN P702 AND PROCEED TO NTANDAKUWELA RESERVE LOADIN RESERVE LOADING AND OFF LOADING ALONG THE ROAD, PROCEED TO SA ALONG THE ROAD AND TURN BACK TO ULUNDI –PLAZA TAXI RANK USING T	g and c Ngoyai	OFF LOADING ALONG THE ROAD, PROCEED TO MANEKWANE NE RESERVE LOADING AND OFF LOADING AND OFF LOADING
12.10	KZPRERC2797471 - ULUNDI TO WELA (LOCAL) FROM ULUNDI-PLAZA TAXI RANK TURN RIGHT TO JOIN PRINCESS MAGOOG WITH P702 AND TURN RIGHT TO WELLA RESERVE LOADING AND OFF LOADIN WITH SAME ROUTE TO ULUNDI-PLAZA TAXI RANK.		
12.11	KZPRERC2797520 - ULUNDI TO ZONDELA (LOCAL) FROM ULUNDI – PLAZA TAXI RANK TURN LEFT TO JOIN PRINCESS MAGOGO JOIN KING MPANDE STREET, PASS KING MAGEBA PUBLIC SCHOOL AND BAC		
12.12	KZPRERC2797569 - ULUNDI TO THOKOZA (LOCAL) FROM ULUNDI – PLAZA TAXI RANK TURN RIGHT TO JOIN PRINCESS MAGOG KING CETSHWAYO HIGHWAYP700 TURN RIGHT TOWARDS THENGISANGAY LOADING ALONG THE ROAD PROCEED TO THOKOZA RESERVE AND RETUR	E PRIMA	RY SCHOOL AND PASS THOKOZA STORE LOADING AND OFF
12.13	KZPRERC2797618 - ULUNDI TO EZIHLABENI (LOCAL) FROM ULUNDI-PLAZA TAXI RANK TURN RIGHT TO JOIN PRINCESS MAGOGO JOIN KING CETSHWAYO\P700 PASS ONDINI MUSEUM TURN LEFT TO NDAYIN ULUNDI PLAZA TAXI RANK WITH SAME ROUTE.		
	OLUNDI PLAZA TAXI RANK WITH SAME ROUTE.		

CONTINUES ON PAGE 130 OF BOOK 2

Printed by and obtainable from the Government Printer, Bosman Street, Private Bag X85, Pretoria, 0001. Contact Centre Tel: 012-748 6200. eMail: info.egazette@gpw.gov.za Publications: Tel: (012) 748 6053, 748 6061, 748 6065



Vol: 16

KwaZulu-Natal Province KwaZulu-Natal Provinsie Isifundazwe saKwaZulu-Natali

Provincial Gazette • Provinsiale Koerant • Igazethi Yesifundazwe

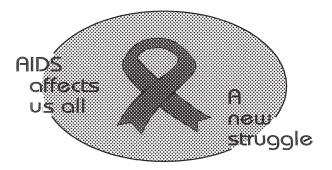
(Registered at the post office as a newspaper) • (As 'n nuusblad by die poskantoor geregistreer) (Irejistiwee njengephephandaba eposihhovisi)

PIETERMARITZBURG

15 DECEMBER 2022 15 DESEMBER 2022

Part 2 of 3

We all have the power to prevent AIDS



Prevention is the cure

AIDS HEWUNE

No: 2488

0800 012 322

DEPARTMENT OF HEALTH

N.B. The Government Printing Works will not be held responsible for the quality of "Hard Copies" or "Electronic Files" submitted for publication purposes







LGKZNG33-2022-NOV

REGION: ALL

KZPRERC2797667 - ULUNDI TO NHLUNGWANE (LOCAL)
FROM ULUNDI - PLAZA TAXI RANK TURN RIGHT TO JOIN PRINCESS MAGOGO AND TURN LEFT TO JOIN KING CETSHWAYO HIGHWAY \P700 PASS
NQUNQE PRIMARY SCHOOL, PASS MLABA TRIBAL AUTHORITY SCHOOL, TURN LEFT TO NTILINGWE RESERVE LOADING AND OFF LOADING ALONG
THE ROAD AND TURN BACK TO P700 TURN LEFT TO KWATHUTHU, PROCEED TO NKONJANE LOADING AND OFF LOADING ALONG THE ROAD, AND
TURN BACK TO P700, TURN LEFT TO NTABANKULU RESERVE LOADING AND OFF LOADING ALONG THE ROAD. TURN BACK TO P700 PROCEED TO
DINDI RESERVE WITH P700 LOADING AND OFF LOADING ALONG THE ROAD ,TURN RIGHT WITH D1702 TO NJOMELWANE RESERVE LOADING AND OFF
LOADING ALONG THE ROAD AND TURN BACK TO P700 PROCEED AND PASS NHLUNGWANE HIGH SCHOOL TURN LEFT TO ZILULWANE RESERVE
LOADING ALONG THE ROAD AND BACK TO P700 PROCEED AND TURN RIGHT WITH D1733 TO NOULWANE RESERVE LOADING AND OFF
LOADING ALONG THE ROAD AND BACK TO P700 PROCEED AND TURN LEFT WITH HLUSHWANA PRIMARY SCHOOL TO BHEKIMBAZO RESERVE AND
BACK TO ULUNDI-PLAZA TAXI RANK USING THE SAME ROUTE. 12.14

BACK TO ULUNDI-PLAZA TAXI RANK USING THE SAME ROUTE 12.15 KZPRERC2797716 - ULUNDI TO OKHUKHO (LOCAL)

FROM ULUNDI PLAZA TAXI RANK TURN RIGHT TO JOIN PRINCESS MAGOGO STREET, AND TURN LEFT TO JOIN KING DINIZULU HIGHWAY AND TURN LEFT TO KING CETSHWAYO\P700 PASS MGABABA RESERVE LOADING AND OFF LOADING ALONG THE ROAD PROCEED TO OKHUKHO MINE AND TURN BACK TO ULUNDI PLAZA TAXI RANK USING THE SAME ROUTE.

12.16

KZPRERC2797765 - ULUNDI TO DUMANENI (LOCAL) FROM ULUNDI PLAZA TAXI RANK TURN RIGHT TO JOIN PRINCESS MAGOGO STREET AND TURN LEFT TO KING CETSHWAYO\P700 AND TURN RIGHT TO DUMANENI RESERVE LOADING AND OFF LOADING ALONG THE ROAD PASS TSHENILOLWAZI SCHOOL PROCEED TO DUMANENI AND PASS KWAMAYISE STORE AND PROCEED TO EKUJULENI SCHOOL AND TURN BACK TO ULUNDI-PLAZA TAXI RANK USING THE SAME ROUTE

KZPRERC2797814 - ULUNDI TO HLOPHEKHULU (LOCAL) 12.17

FROM ULUNDI-PLAZA TAXI RANK TURN RIGHT TO PRINCESS MAGOGO STREET AND TURN LEFT TO KING DINIZULU HIGHWAY AND TURN LEFT TO KING CETSHWAYO AND TURN LEFT WITH D1700 PROCEED TO HLOPHEKHULU TURN RIGHT TO D1715 PASS KWAGIJIMA STORE AND TURN BACK AND TURN BACK AND TURN BACK AT HLOPHEKHULU RESERVE AND TURN BACK TO ULUNDI-PLAZA TAXI RANK USING THE SAME ROUTE.

12.18

KZPRERC2797863 - ULUNDI TO KWACEZA (LOCAL)
FROM ULUNDI PLAZA TAXI RANK ASSOCIATION TURN RIGHT TO JOIN PRINCESS MAGOGO STREET AND TURN RIGHT TO JOIN KING DINUZULU
HIGHWAY PROCEED TO JOIN P522,PROCEED TO MADAKA RESERVE LOADING AND OFF LOADING ALONG THE ROAD, PROCEED TO NDINDE RESERVE
LOADING AND OFF LOADING ALONG THE ROAD, PROCEED TO MAME RESERVE, LOADING AND OFF LOADING ALONG THE ROAD PROCEED WITH
P52/R66 AND TURN LEFT WITH P487 TO KWACEZA PROCEED TO PHANGODE RESERVE LOADING AND OFF LOADIND ALONG THE ROAD, PROCEED
TO EZIMFABENI RESERVE LOADING AND OFF LOADING ALONG THE ROAD, PROCEED ROAD, PROCEED TO DAMBA RESERVE LOADING AND OFF LOADING ALONG THE ROAD, PROCEED TO MILONGA RESERVE LOADING AND OFF LOADING AND HOSPITAL AND TURN BACK TO CEZA HOSPITAL, PROCEED TO MPHONGOZINI SCHOOL LOADING AND OFF LOADING ALONG THE ROAD AND BACK TO ULUNDI PLAZA TAXI RANK USING THE SAME ROUTE.

12.19

KZPRERC2797912 - ULUNDI TO ISITETEMUN IDLEBE (LOCAL)
FROM ULUNDI-TAXI RANK AND TURN RIGHT TO JOIN PRINCESS MAGOGO STREET AND TURN RIGHT TO JOIN KING DINIZULU HIGHWAY AND TURN
LEFT TO JOIN P244 AND PROCEED PASS NKONJENI AREA, AND PROCEED TO MHLAHLANE RESERVE AND TURN RIGHT TO JOIN P704 PROCEED TO
KWAMAHLEZA RESERVE AND TURN RIGHT TO JOIN 2292, PROCEED TO GOQO RESERVE, PROCEED TO KWANGENETSHENI RESERVE AND TURN BACK
TO JOIN P704, PROCEED AND PASS IDLEBE STORE AND TURN RIGHT TO D1718, PASS IDLEBE SCHOOL AND TURN RIGHT WITH 2293 PROCEED TO
OGODWENI RESERVE PROCEED TO D1718 AND TURN RIGHT WITH P704 PASS MWELASE PRIMARY SCHOOL PROCEED TO MLOVU RESERVE AND
TURN BACK WITH P704 AND TURN RIGHT WITH D1719 TO ISITETEMU RESERVE LOADING AND OFF LOADING ALONG THE ROAD AND TURN BACK TO
ULUNDI -PLAZA TAXI RANK USING THE SAME ROUTE.

12.20 KZPRERC2797961 - ULUNDI TO OSUTHU (LOCAL)

TO FROM ULUNDI PLAZA TAXI RANK TURN RIGHT TO JOIN PRINCESS MAGOGO STREET AND TURN RIGHT TO JOIN KING DINIZULU HIGHWAY PROCEED TO P522 PASS NDINDE RESERVE PROCEED PASS KWAMAME TURN LEFT WITH D1820 TO OSUTU RESERVE LOADING AND OFF LOADING ALONG THE ROAD PROCEED PASS SONKESHANA PRIMARY SCHOOL LOADING AND OFF LOADING ALONG THE ROAD ,PROCEED AND PASS OSUTHU SCHOOL LOADING AND OFF LOADING ALONG THE ROAD PROCEED AND PASS QUEEN KAMSWELI SCHOOL LOADING AND OFF LOADING ALONG THE ROAD AND PROCEED TO OSUTHU TAXI RANK LOADING AND OFF LOADING ALONG THE ROAD AND TURN BACK TO ULUNDI PLAZA TAXI RANK USING THE SAME ROUTE

12.21

KZPRERC2798010 - ULUNDI TO ESIGODIPHOLA (LOCAL)
FROM ULUNDI PLAZA TAXI RANK AND TURN RIGHT TO JOIN PRINCESS MAGOGO STREET AND TURN LEFT TO JOIN KING DINIZULU HIGHWAY AND
TURN RIGHT TO JOIN R34 LOADING AND OFF LOADING ALONG THE ROAD PROCEED AND PASS MAKHOSINI RESERVE AND TURN RIGHT TO
LANDULWAZI PRIMARY SCHOOL AND PROCEED TO ESIGODIPHOLA RESERVE LOADING AND OFF LOADING ALONG THE ROAD, PROCEED AND PASS
LANDULWAZI PRIMARY SCHOOL LOADING AND OFF LOADING ALONG THE ROAD AND TURN BACK TO ULUNDI PLAZA TAXI RANK USING THE SAME ROUTE DETAILED

KZPRERC2798059 - ULUNDI TO DENNY DALTON (LOCAL) FROM ULUNDI PLAZA TAXI RANK AND TURN RIGHT TO JOIN PRINCESS MAGOGO STREET AND TURN LEFT TO JOIN KING DINIZULU HIGHWAY PROCEED TO ULUNDI 19 WITH P52 AND TURN HIGHT TO JOIN PHINCESS MAGGIGS STREET AND TURN LEFT TO JOIN KING DINIZULU HIGHWAY
PROCEED TO ULUNDI 19 WITH P52 AND TURN RIGHT TO JOIN R34, PROCEED TO EMAKHOSINI RESERVE LOADING AND OFF LOADING ALLONG THE
PROCEED AND CROSS MAPHOMA BRIDGE PASS MPOFAZANA CRÈCHE PROCEED TO P47 AND TURN RIGHT TO DENNY DALTON PASS MDUMEZWENI
STORE LOADING AND OFF LOADING ALONG THE ROAD PROCEED AND TURN RIGHT WITH PASS BUHLEBELANGA SCHOOL LOADING AND OFF
LOADING ALONG THE ROAD AND TURN LEFT PASS MPUNGAMHLOPHE POLICE STATION LOADING AND OFF LOADING ALONG THE ROAD PASS
PENTECOSTAL CHURCH LOADING AND OFF LOADING ALONG THE ROAD PROCEED WITH D 3142 LOADING AND OFF LOADING ALONG THE ROAD AND TURN LEFT WITH D 3144 PROCEED TO EZIBOMVU RESERVE AND TURN BACK TO ULUNDI-PLAZA TAXI RANK USING THE SAME ROUTE

12.23

KZPRERC2798108 - ULUNDI TO BABANANGO (LOCAL DISTANCE)
FROM ULUNDI – PLAZA TAXI RANK AND TURN RIGHT TO JOIN PRINCESS MAGOGO STREET AND TURN LEFT TO JOIN KING DINIZULU HIGHWAY, AND
PROCEED TO ULUNDI 19 WITH R 66 TO JOIN R34 PASS EMAKHOSINI RESERVE AND TURN LEFT TO BABANANGO RESERVE WITH P432 LOADING AND
OFF LOADING ALONG THE ROAD PROCEED WITH P432 TO BABANAGO PASS KONINGSDAL FARM PROCEED AND CROSS MPEMBENI BRIDGE
PROCEED TO P250,LOADING AND OFF LOADING ALONG THE ROAD TURN RIGHT TO JOIN P48 PROCEED TO BABANANGO LOADING AND OFF LOADING ALONG THE ROAD, PASS BABANANGO VILLAGE PROCEED TO BABANANGO TAXI RANK AND TURN BACK TO ULUNDI -PLAZA TAXI RANK USING THE

KZPRERC2798157 - ULUNDI VIA KWACEZA TO VRYHEID (LONG DISTANCE) 12.24

FROM ULUNDI-PLAZA TAXI RANK TURN RIGHT TO JOIN PRINCESS MAGOGO STREET AND TURN RIGHT TO JOIN KING DINIZULU HIGHWAY PROCEED TO JOIN P522, PROCEED TO MADAKA RESERVE LOADING AND OFF LOADING ALONG THE ROAD, PROCEED TO NDINDE RESERVE LOADING AND OFF LOADING ALONG THE ROAD, PROCEED TO MAME RESERVE, LOADING AND OFF LOADING ALONG THE ROAD PROCEED WITH P522\ R66 AND TURN LOADING ALONG THE HOAD, PROCEED TO MAME RESERVE, LOADING AND OFF LOADING ALONG THE HOAD PROCEED WITH PS221 466 AND TURN LEFT TO KWA-CEZA PROCEED TO PHANGODE RESERVE, LOADING AND OFF LOADING ALONG THE ROAD, PROCEED TO EZIMFABENI RESERVE, LOADING AND OFF LOADING ALONG THE ROAD, PROCEED TO DAMBA RESERVE LOADING ALONG THE ROAD, PROCEED TO DAMBA RESERVE LOADING AND OFF LOADING ALONG THE ROAD, PROCEED TO NHLONGA RESERVE LOADING AND OFF LOADING ALONG THE ROAD, PROCEED TO KWA-BRUSH RESERVE LOADING AND OFF LOADING AND TURN BACK TO KWADUVELA USING THE SAME ROUTE.

12.25



12.26		KZPRERC2798304 - ULUNDI TO DUNDEE (LONG DISTANCE) FROM ULUNDI TAXI RANK TURN RIGHT TO JOIN PRINCESS MAGOGO AND TURN LEFT TO JOIN KING DINIZULU HIGHWAY JOIN R66, PROCEED TO ULUNDI19 AND TURN RIGHT TO JOIN R34 PROCEED AND TURN LEFT TO JOIN R33, TURN LEFT AND PROCEED WITH R33 TO DUNDEE AND TURN RIGHT TAXI RANK. OFFLOAD AND LOAD PASSENGERS BACK TO ULUNDI USING THE SAME ROUTE.
1	2.27	KZPRERC2798353 - ULUNDI TO NEWCASTLE (LONG DISTANCE) FROM ULUNDI PLAZA TAXI RANK TURN RIGHT TO JOIN PRINCESS MAGOGO TURN LEFT TO JOIN KING DINUZULU HIGHWAY JOIN R66 TURN RIGHT TO JOIN R34 PROCEED AND TURN LEFT TO JOIN R 33 AND TURN LEFT PROCEED AND TURN RIGHT AT BLOOD RIVER INTERSECTION, PROCEED TURN LEFT TO JOIN P483 TURN LEFT TO JOIN N11 TURN RIGHT TO JOIN ALLEN STREET JOIN MURCHISON STREET AND TURN TO NEWCASTLE TAXI RANK USING VOORTREKKER STREET DROP PASSENGERS, PICK UP PASSENGERS AND RETURN TO ULUNDI USING THE SAME ROUTE.
1	2.28	KZPRERC2798402 - ULUNDI TO LADYSMITH (LONG DISTANCE) FROM ULUNDI TAXI RANK TURR RIGHT TO JOIN PRINCESS MAGOGO STREET, TURN LEFT TO JOIN KING DINUZULU HIGHWAY, PROCEED TO ULUNDI 19 TURN RIGHT TO JOIN R34, PROCEED TO R33, PROCEED TO DUNDEE PROCEED TO R602, PROCEED TO N11 BECOMING NEWCASTLE ROAD, PROCEED TO LADYSMITH TAXI RANK ON QUEEN STREET OFF LOADING AND LOADING AND BACK TO ULUNDI USING THE SAME ROUTE.
1	2.29	KZPRERC2798206 - ULUNDI VIA KWADUVELA TO JOHANNESBURG (LONG DISTANCE) FROM ULUNDI TAXI RANK TURN RIGHT TO JOIN PRINCESS MAGOGO STREET AND TURN RIGHT TO JOIN KING DINIZULU HIGHWAY AND TURN LEFT TO JOIN P522 PROCEED TO MADAKA RESERVE, PROCEED TO MAME RESERVE, PROCEED WITH P522YR66 AND TURN LEFT TO P487 TO KWACEZA PROCEED TO PHANGODE RESERVE, PROCEED TO EZIMFABENI RESERVE, PROCEED TO DLABANE RESERVE PROCEED, TO DAMBA RESERVE PROCEED TO NHLONGA RESERVE, PROCEED TO KWABRUSH RESERVE, TURN WITH D1722 TO RESERVE, PROCEED TO KWADUVELA RESERVE PROCEED TO THULASIZWEOZEZA HOSPITAL, PROCEED TO MHONGOZINI SCHOOL PROCEED TO WADUVELA LOADING PROCEED TO P487, TURN RIGHT TO JOIN R34, AND TURN RIGHT TOWARDS VRYHEID, AND TURN LEFT TO JOIN R33 TURN RIGHT PROCEED TO JOIN N11 PROCEED TO VOLKRUST PROCEED TO R23, PROCEED TO N3, PROCEED TO M2 PROCEED TO JOIN RISSIK STREET PROCEED TO PARK CITY RANK, LOADING AND LOFE LOADING ALONG THE ROAD. AND TURN BACK TO ILLUND LISING THE SAME ROUTE.



LGKZNG33-2022-NOV

1)	Application Number: APP0142969	2)	Gazette Number: LGKZNG33-2022-NOV
3)	Applicant: E MADONDO ID NO. 5703075361083 Association: MAHLABATHINI-ULUNDI TRANS. ASSOCIATION	4)	Applicant Address: P O BOX 13 MAHLABATHINI 3865
5)	Existing Licence Holder: NOT APPLICABLE ID NO. NOT APPLICABLE	6)	Existing Licence Holder Address: NOT APPLICABLE
7)	Type of application: ADD AUTHORISATIONS/ROUTES	8)	Operating Licence Number: LGKZN0803001244
9)	Vehicle Type: MINIBUS	10)	1 X 15 (SEATED) + 0 (STANDING)
11)	Region: ZULULAND		
12.1	KZPRERC2797030 - ULUNDI TO MABEDLANA (LOCAL) FROM ULUNDI PLAZA TAXI RANK TURN RIGHT TO JOIN PRINCESS MAGOGO GUMEDE STREET WHICH BECOMES UMKHULUTSHANE STREET AND TURN ' LOADING AND OFFLOADING ALONG THE ROAD, TURN RIGHT ON THE RESER OFFLOADING ALONG THE ROAD AND TURN BACK TO ULUNDI PLAZA TAXI R.	TO JOIN RVOIR TA	P734 ROAD TO NDLOVANE HIGH SCHOOL ROAD.GO STRAIGHT, ANKS TOWARDS MHLAHLANE RESERVE LOADING AND
12.2	KZPRERC2797079 - ULUNDI TO MKHAZANA (LOCAL) FROM ULUNDI PLAZA TAXI RANK TURN RIGHT TO JOIN PRINCESS MAGGGO LOADING ALONG THE ROAD STRAIGHT AND PASS MAQHINGA HIGH SCHOOI BACK TOWARDS WHITE UMFOLOZI BRIDGE TOWARDS KWAMJIBHA RESERV ROUTE.	L TURN F	RIGHT TOWARDS GODLUMKHONTO PRIMARY SCHOOL AND TURN
12.3	KZPRERC2797177 - ULUNDI TO UNIT C & D (LOCAL) FROM ULUNDI PLAZA TAXI RANK TURN RIGHT TO JOIN PRINCESS MAGOGO PASS UNIT C LOADING AND OFF LOADING ALONG THE ROAD PASS, PRINCE SECTION D AND TURN LEFT TO JOIN DR. DENNIS MADIDE STREET PROCEEI THE ROAD TURN RIGHT TO JON F.T MDLALOSE STREET LOADING AND OFF USING THE SAME ROUTE.	DABULA DING TO	AMANZI SCHOOL TURN RIGHT TO JOIN KING SHAKA STREET TO EMTHONJANENI STREET LOADING AND OFF LOADING ALONG
12.4	KZPRERC2797226 - ULUNDI TO MASHONA (LOCAL) FROM ULUNDI PLAZA TAXI RANK TURN RIGHT TO JOIN PRINCESS MAGOGO LOADING ALONG THE ROAD, PASS MAHLABATHINI PRIMARY SCHOOL TURN PROCEED TO ST. FRANCIS HOSPITAL AND TURN BACK TO ULUNDI PLAZA TA	RIGHT 1	TO JOIN P702 LOADING AND OFF LOADING ALONG THE ROAD
12.5	KZPRERC2797275 - ULUNDI TO NKONJENI (LOCAL) FROM ULUNDI PLAZA TAXI RANK TURN RIGHT TO JOIN PRINCESS MAGOGO JOIN P244:MAYIWANE-MASHONA JUNCTION TURN RIGHT WITH D1721 TO NK PROCEED TO KWAPHINDANGENE RESERVE LOADING AND OFF LOADING AI LOADING ALONG THE ROAD, PROCEED WITH D1717 TO VEZUNYAWO AND RANK USING THE SAME ROUTE.	ONJENI ONG TH	HOSPITAL LOADING AND OFF LOADING ALONG THE ROAD IE ROAD, PROCEED TO KWANGILAZI STORE LOADING AND OFF
12.6	KZPRERC2797324 - ULUNDI TO NHLAZATSHE (LOCAL) FROM ULUNDI PLAZA TAXI RANK TURN RIGHT TO JOIN PRINCESS MAGOGO LEFT WITH P244 PROCEED TO MHLAHLANE RESERVE LOADING AND OFF LO NHLAZATSHE RESERVE LOADING AND OFF LOADING ALONG THE ROAD ANI	DADING A	ALONG THE ROAD, PASS THWASANE HIGH SCHOOL PROCEED TO
12.7	KZPRERC2797373 - ULUNDI TO XOLO \ LOMO (LOCAL) FROM ULUNDI PLAZA TAXI RANK TURN RIGHT TO JOIN PRINCESS MAGGGO RIGHT TO JOIN P702 PROCEED AND PASS MASHONA, PASS ST FRANSIS, PA ROAD AND PROCEED TO XOLO LOADING AND OFF LOADING ALONG THE RI ALONG THE ROAD AND TURN LEFT TO XASANA RESERVE LOADING AND OF LOMO RESERVE LOADING AND OFF LOADING ALONG THE ROAD, PROCEED PROCEED WITH P702 AND PASS LOMO CLINIC LOADING AND OFF LOADING WITHP702 LOADING AND OFF LOADING ALONG THE ROAD AND TURN BACK	SS KWA DAD PR F LOADI TO ISIPI ALONG	VUTHELA RESERVE, LOADING AND OFF LOADING ALONG THE OCEED TO ISPHIVA RESERVELLOMO LOADING AND OFF LOADING NG ALONG THE ROAD.AND TURN BACK TO P702 PROCEED TO HIVA RESERVE LOADING AND OFF LOADING ALONG THE ROAD THE ROAD AND PASS MTHUNZIWOXOLO SCHOOL PROCEED
12.8	KZPRERC2797422 - ULUNDI TO NTANDAKUWELA (LOCAL). FROM ULUNDI PLAZA TAXI RANK TURN RIGHT TO JOIN PRINCESS MAGOGO RIGHT TO JOIN P702 AND PROCEED TO NTANDAKUWELA RESERVE LOADIN RESERVE LOADING AND OFF LOADING ALONG THE ROAD, PROCEED TO SA ALONG THE ROAD AND TURN BACK TO ULUNDI –PLAZA TAXI RANK USING T	g and c Ngoyan	OFF LOADING ALONG THE ROAD, PROCEED TO MANEKWANE NE RESERVE LOADING AND OFF LOADING AND OFF LOADING
12.9	KZPRERC2797471 - ULUNDI TO WELA (LOCAL) FROM ULUNDI-PLAZA TAXI RANK TURN RIGHT TO JOIN PRINCESS MAGOOG WITH P702 AND TURN RIGHT TO WELA RESERVE LOADING AND OFF LOADIN WITH SAME ROUTE TO ULUNDI-PLAZA TAXI RANK.		
12.10	KZPRERC2797520 - ULUNDI TO ZONDELA (LOCAL) FROM ULUNDI – PLAZA TAXI RANK TURN LEFT TO JOIN PRINCESS MAGOGO JOIN KING MPANDE STREET, PASS KING MAGEBA PUBLIC SCHOOL AND BAG		
12.11	KZPRERC2797569 - ULUNDI TO THOKOZA (LOCAL) FROM ULUNDI – PLAZA TAXI RANK TURN RIGHT TO JOIN PRINCESS MAGOG KING CETSHWAYO HIGHWAYP700 TURN RIGHT TOWARDS THENGISANGAY LOADING ALONG THE ROAD PROCEED TO THOKOZA RESERVE AND RETUR	E PRIMA	RY SCHOOL AND PASS THOKOZA STORE LOADING AND OFF
12.12	KZPRERC2797618 - ULUNDI TO EZIHLABENI (LOCAL) FROM ULUNDI-PLAZA TAXI RANK TURN RIGHT TO JOIN PRINCESS MAGOGO JOIN KING CETSHWAYO\P700 PASS ONDINI MUSEUM TURN LEFT TO NDAYIN ULUNDI PLAZA TAXI RANK WITH SAME ROUTE.		
12.13	KZPRERC2797667 - ULUNDI TO NHLUNGWANE (LOCAL) FROM ULUNDI - PLAZA TAXI RANK TURN RIGHT TO JOIN PRINCESS MAGOGG NQUNQE PRIMARY SCHOOL, PASS MLABA TRIBAL AUTHORITY SCHOOL, TU THE ROAD AND TURN BACK TO P700 TURN LEFT TO KWATHUTHU, PROCEEI TURN BACK TO P700,TURN LEFT TO NTABANKULU RESERVE LOADING AND DINDI RESERVE WITH P700 LOADING AND OFF LOADING ALONG THE ROAD LOADING ALONG THE ROAD AND TURN BACK TO P700 PROCEED AND PASS LOADING AND OFF LOADING ALONG THE ROAD AND TURN BACK TO P700 TI LOADING ALONG THE ROAD AND BACK TO P700 PROCEED AND TURN LEFT BACK TO ULUNDI-PLAZA TAXI RANK USING THE SAME ROUTE.	RN LEFT D TO NK OFF LOA ,TURN R NHLUNG URN RIG	TO NTILINGWE RESERVE LOADING AND OFF LOADING ALONG ONJANE LOADING AND OFF LOADING ALONG THE ROAD ,AND ADING ALONG THE ROAD. TURN BACK TO P700 PROCEED TO IGHT WITH D1702 TO NJOMELWANE RESERVE LOADING AND OFF GWANE HIGH SCHOOL TURN LEFT TO ZILULWANE RESERVE HT WITH D1733 TO NOULWANE RESERVE LOADING AND OFF



LGKZNG33-2022-NOV

REGION: ALL

KZPRERC2797716 - ULUNDI TO OKHUKHO (LOCAL) FROM ULUNDI PLAZA TAXI RANK TURN RIGHT TO JOIN PRINCESS MAGOGO STREET, AND TURN LEFT TO JOIN KING DINIZULU HIGHWAY AND TURN LEFT TO KING CETSHWAYOVP700 PASS MGABABA RESERVE LOADING AND OFF LOADING ALONG THE ROAD PROCEED TO OKHUKHO MINE AND TURN 12.14 BACK TO ULUNDI PLAZA TAXI RANK USING THE SAME ROUTE 12.15 KZPRERC2797765 - ULUNDI TO DUMANENI (LOCAL) FROM ULUNDI PLAZA TAXI RANK TURN RIGHT TO JOIN PRINCESS MAGOGO STREET AND TURN LEFT TO KING CETSHWAYO\P700 AND TURN RIGHT TO DUMANENI RESERVE LOADING AND OFF LOADING ALONG THE ROAD PASS TSHENILOLWAZI SCHOOL PROCEED TO DUMANENI AND PASS KWAMAYISE STORE AND PROCEED TO EKUJULENI SCHOOL AND TURN BACK TO ULUNDI-PLAZA TAXI RANK USING THE SAME ROUTE. KZPRERC2797814 - ULUNDI TO HLOPHEKHULU (LOCAL)
FROM ULUNDI-PLAZA TAXI RANK TURN RIGHT TO PRINCESS MAGOGO STREET AND TURN LEFT TO KING DINIZULU HIGHWAY AND TURN LEFT TO
KING CETSHWAYO AND TURN LEFT WITH D1700 PROCEED TO HLOPHEKHULU TURN RIGHT TO D1715 PASS KWAGIJIMA STORE AND TURN BACK AND 12.16 TURN BACK AT HLOPHEKHULU RESERVE AND TURN BACK TO ULUNDI-PLAZA TAXI RANK USING THE SAME ROUTE KZPRERC2797863 - ULUNDI TO KWACEZA (LOCAL)
FROM ULUNDI PLAZA TAXI RANK ASSOCIATION TURN RIGHT TO JOIN PRINCESS MAGOGO STREET AND TURN RIGHT TO JOIN KING DINUZULU
HIGHWAY PROCEED TO JOIN P522,PROCEED TO MADAKA RESERVE LOADING AND OFF LOADING ALONG THE ROAD, PROCEED TO NDINDE RESERVE
LOADING AND OFF LOADING ALONG THE ROAD, PROCEED TO MAME RESERVE, LOADING AND OFF LOADING ALONG THE ROAD PROCEED WITH 12.17 LOADING AND OFF LOADING ALONG THE ROAD, PROCEED TO MAME RESERVE, LOADING AND OFF LOADING ALONG THE ROAD PROCEED WITH P52/R66 AND TURN LEFT WITH P487 TO KWACEZA PROCEED TO PHANGODE RESERVE LOADING AND OFF LOADIND ALONG THE ROAD, PROCEED TO EZIMFABENI RESERVE LOADING AND OFF LOADING ALONG THE ROAD, PROCEED TO DIABANE RESERVE LOADING AND OFF LOADING ALONG THE ROAD, PROCEED TO DAMBA RESERVE LOADING AND OFF LOADING ALONG THE ROAD, PROCEED TO NHLONGA RESERVE LOADING AND OFF LOADING ALONG THE ROAD, TURN WITH D1722 TO THULASIZWE RESERVE LOADING AND OFF LOADING ALONG THE ROAD, TURN WITH D1722 TO THULASIZWE RESERVE LOADING AND OFF LOADING ALONG THE ROAD, PROCEED TO KWADUVELA RESERVE, AND TURN LEFT TO THULASIZWE HOSPITAL AND TURN BACK TO CEZA HOSPITAL, PROCEED TO MPHONGOZINI SCHOOL LOADING AND OFF LOADING ALONG THE ROAD AND BACK TO ULUNDI PLAZA TAXI RANK USING THE SAME ROUTE. KZPRERC2797912 - ULUNDI TO ISITETEMU IDLEBE (LOCAL)
FROM ULUNDI-TAXI RANK AND TURN RIGHT TO JOIN PRINCESS MAGOGO STREET AND TURN RIGHT TO JOIN KING DINIZULU HIGHWAY AND TURN
LEFT TO JOIN P244 AND PROCEED PASS NKONJENI AREA, AND PROCEED TO MHLAHLANE RESERVE AND TURN RIGHT TO JOIN P704 PROCEED TO
KWAMAHLEZA RESERVE AND TURN RIGHT TO JOIN 2292,PROCEED TO GOQO RESERVE, PROCEED TO KWANGENETSHENI RESERVE AND TURN BACK
TO JOIN P704,PROCEED AND PASS IDLEBE STORE AND TURN RIGHT TO D1718, PASS IDLEBE SCHOOL AND TURN RIGHT WITH 2293 PROCEED TO
OGODWENI RESERVE PROCEED TO D1718 AND TURN RIGHT WITH P704 PASS MWELASE PRIMARY SCHOOL PROCEED TO MLOVU RESERVE AND
TURN BACK WITH P704 AND TURN RIGHT WITH D1719 TO ISITETEMU RESERVE LOADING AND OFF LOADING ALONG THE ROAD AND TURN BACK TO 12.18 ULUNDI -PLAZA TAXI RANK USING THE SAME ROUTE. KZPRERC2797961 - ULUNDI TO OSUTHU (LOCAL) 12.19 KZPHERCZ/97961 - JUDIO TO COUTHO (LOCAL)
FROM ULUNDI PLAZA TAXI RANK TURN RIGHT TO JOIN PRINCESS MAGOGO STREET AND TURN RIGHT TO JOIN KING DINIZULU HIGHWAY PROCEED
TO PS22 PASS NDINDE RESERVE PROCEED PASS KWAMAME TURN LEFT WITH D1820 TO OSUTU RESERVE LOADING AND OFF LOADING ALONG THE
ROAD PROCEED PASS SONKESHANA PRIMARY SCHOOL LOADING AND OFF LOADING ALONG THE ROAD ,PROCEED AND PASS OSUTHU SCHOOL
LOADING AND OFF LOADING ALONG THE ROAD PROCEED AND PASS QUEEN KAMSWELI SCHOOL LOADING AND OFF LOADING ALONG THE ROAD AND PROCEED TO OSUTHU TAXI RANK LOADING AND OFF LOADING ALONG THE ROAD AND TURN BACK TO ULUNDI PLAZA TAXI RANK USING THE KZPRERC2798010 - ULUNDI TO ESIGODIPHOLA (LOCAL) FROM ULUNDI PLAZA TAXI RANK AND TURN RIGHT TO JOIN PRINCESS MAGOGO STREET AND TURN LEFT TO JOIN KING DINIZULU HIGHWAY AND TURN RIGHT TO JOIN R34 LOADING AND OFF LOADING ALONG THE ROAD PROCEED AND PASS MAKHOSINI RESERVE AND TURN RIGHT TO LANDULWAZI PRIMARY SCHOOL AND PROCEED TO ESIGODIPHOLA RESERVE LOADING AND OFF LOADING ALONG THE ROAD, PROCEED AND PASS 12.20 ANDULWAZI PRIMARY SCHOOL LOADING AND OFF LOADING ALONG THE ROAD AND TURN BACK TO ULUNDI PLAZA TAXI RANK USING THE SAME KZPRERC2798059 - ULUNDI TO DENNY DALTON (LOCAL)
FROM ULUNDI PLAZA TAXI RANK AND TURN RIGHT TO JOIN PRINCESS MAGOGO STREET AND TURN LEFT TO JOIN KING DINIZULU HIGHWAY
PROCEED TO ULUNDI 19 WITH P52 AND TURN RIGHT TO JOIN R34, PROCEED TO EMAKHOSINI RESERVE LOADING AND OFF LOADING ALONG THE
PROCEED AND CROSS MAPHOMA BRIDGE PASS MPOFAZANA CRÈCHE PROCEED TO P47 AND TURN RIGHT TO DENNY DALTON PASS MDUMEZWENI
STORE LOADING AND OFF LOADING ALONG THE ROAD PROCEED AND TURN RIGHT WITH PASS BUHLEBELANGA SCHOOL LOADING AND OFF
LOADING ALONG THE ROAD AND TURN LEFT PASS MPUNGAMHLOPHE POLICE STATION LOADING AND OFF LOADING ALONG THE ROAD PASS
PENTECOSTAL CHURCH LOADING AND OFF LOADING ALONG THE ROAD PROCEED WITH D 3142 LOADING AND OFF LOADING ALONG THE ROAD AND 12.21 TURN LEFT WITH D 3144 PROCEED TO EZIBOMVU RESERVE AND TURN BACK TO ULUNDI-PLAZA TAXI RANK USING THE SAME ROUTE KZPRERC2798108 - ULUNDI TO BABANANGO (LOCAL DISTANCE) FROM ULUNDI – PLAZA TAXI RANK AND TURN RIGHT TO JOIN PRINCESS MAGOGO STREET AND TURN LEFT TO JOIN KING DINIZULU HIGHWAY, AND PROCEED TO ULUNDI 19 WITH R 66 TO JOIN R34 PASS EMAKHOSINI RESERVE AND TURN LEFT TO BABANANGO RESERVE WITH P432 LOADING AND OFF LOADING ALONG THE ROAD PROCEED WITH P432 TO BABANAGO PASS KONINGSDAL FARM PROCEED AND CROSS MPEMBENI BRIDGE 12.22 PROCEED TO P250, LOADING AND OFF LOADING ALONG THE ROAD TURN RIGHT TO JOIN P48 PROCEED TO BABANANGO LOADING AND OFF LOADING ALONG THE ROAD, PASS BABANANGO VILLAGE PROCEED TO BABANANGO VILLAGE PROCEED TO BABANANGO TAXI RANK AND TURN BACK TO ULUNDI –PLAZA TAXI RANK USING THE SAME ROUTE SAME HOUTE.

KZPRERC2798157 - ULUNDI VIA KWACEZA TO VRYHEID (LONG DISTANCE)
FROM ULUNDI-PLAZA TAXI RANK TURN RIGHT TO JOIN PRINCESS MAGOGO STREET AND TURN RIGHT TO JOIN KING DINIZULU HIGHWAY PROCEED
TO JOIN P522, PROCEED TO MADAKA RESERVE LOADING AND OFF LOADING ALONG THE ROAD, PROCEED TO NDINDE RESERVE LOADING AND OFF
LOADING ALONG THE ROAD, PROCEED TO MAME RESERVE, LOADING AND OFF LOADING ALONG THE ROAD PROCEED WITH P522/N66 AND TURN
LEFT TO KWA-CEZA PROCEED TO PHANGODE RESERVE LOADING AND OFF LOADING ALONG THE ROAD, PROCEED TO EZIMFABENI RESERVE,
LOADING AND OFF LOADING ALONG THE ROAD, PROCEED TO DLABANE RESERVE LOADING AND OFF LOADING ALONG THE ROAD, PROCEED TO
DAMBA RESERVE LOADING AND OFF LOADING ALONG THE ROAD, PROCEED TO NHLONGA RESERVE LOADING AND OFF LOADING ALONG THE ROAD,
PROCEED TO KWA-BRUSH RESERVE LOADING AND OFF LOADING AND TURN BACK TO KWADUVELA RESERVE PROCEED TO P487 TURN RIGHT TO JOIN R34 ,TURN RIGHT AND PROCEED TO VRYHEID TAXI RANK OFF LOADING AND TURN BACK TO KWADUVELA USING THE SAME ROUTE. 12.23 KZPRERC2798255 - ULUNDI TO DUMANENI (LOCAL) 12.24 FROM ULUNDI PLAZA TAX RANK TURN RIGHT TO JOIN PRINCESS MAGOGO STREET AND TURN LEFT TO JOIN KING DINUZULU AND TURN LEFT TO JOIN KING CETSHWAYO P700 PASS ONDINI MUSEUM PROCEED TO DUMANENI RESERVE LOADING AND OFFLOADING AND BACK THROUGH THE SAME ROUTE. KZPRERC2798304 - ULUNDI TO DUNDEE (LONG DISTANCE)
FROM ULUNDI TAXI RANK TURN RIGHT TO JOIN PRINCESS MAGOGO AND TURN LEFT TO JOIN KING DINIZULU HIGHWAY JOIN R66, PROCEED TO
ULUNDI19 AND TURN RIGHT TO JOIN R34 PROCEED AND TURN LEFT TO JOIN R33, TURN LEFT AND PROCEED WITH R33 TO DUNDEE AND TURN RIGHT
TAXI RANK. OFFLOAD AND LOAD PASSENGERS BACK TO ULUNDI USING THE SAME ROUTE. 12.25

NZPHERCZ/96393 - OLUMIN TO NEWGOSTIE (LONG DISTANCE)
FROM ILUMDI PLAZA TAXI RANK TURN RIGHT TO JOIN PRINCESS MAGOGO TURN LEFT TO JOIN KING DINUZULU HIGHWAY JOIN R66 TURN RIGHT TO
JOIN R34 PROCEED AND TURN LEFT TO JOIN R 33 AND TURN LEFT PROCEED AND TURN RIGHT AT BLOOD RIVER INTERSECTION, PROCEED TURN
LEFT TO JOIN P483 TURN LEFT TO JOIN N11 TURN RIGHT TO JOIN ALLEN STREET JOIN MURCHISON STREET AND TURN TO JURN TO JOIN ALLEN STREET AND TURN TO JURN TO JOIN ALLEN STREET JOIN WIRCHISON STREET AND TURN TO SAME ROUTE.

KZPRERC2798353 - ULUNDI TO NEWCASTLE (LONG DISTANCE)

12.26



LGKZNG33-2022-NOV

12.27	KZPRERC2798402 - ULUNDI TO LADYSMITH (LONG DISTANCE) FROM ULUNDI TAXI RANK TURR RIGHT TO JOIN PRINCESS MAGOGO STREET, TURN LEFT TO JOIN KING DINUZULU HIGHWAY, PROCEED TO ULUNDI 19 TURN RIGHT TO JOIN R34, PROCEED TO R33, PROCEED TO DUNDEE PROCEED TO R602, PROCEED TO N11 BECOMING NEWCASTLE ROAD, PROCEED TO LADYSMITH TAXI RANK ON QUEEN STREET OFF LOADING AND LOADING AND BACK TO ULUNDI USING THE SAME ROUTE.
12.28	KZPRERC2797128 - ULUNDI TO UNIT A (LOCAL) FROM ULUNDI PLAZA TAXI RANK TURN RIGHT TO JOIN PRINCESS MAGOGO AND TURN LEFT TO JOIN KING DINIZULU STREET, TURN LEFT TO JOIN MNYAMANA ROAD TURN LEFT TO JOIN MFOLOZI STREET AND TURN BACK TO ULUNDI PLAZA TAXI RANK USING THE SAME ROUTE.
12.29	KZPRERC2798206 - ULUNDI VIA KWADUVELA TO JOHANNESBURG (LONG DISTANCE) FROM ULUNDI TAXI RANK TURN RIGHT TO JOIN PRINCESS MAGOGO STREET AND TURN RIGHT TO JOIN KING DINIZULU HIGHWAY AND TURN LEFT TO JOIN P522 PROCEED TO MADAKA RESERVE, PROCEED TO MAME RESERVE, PROCEED WITH P522/R66 AND TURN LEFT TO P487 TO KWACCZA PROCEED TO PHANGODE RESERVE, PROCEED TO EZIMFABENI RESERVE, PROCEED TO DLABANE RESERVE PROCEED, TO DAMBA RESERVE PROCEED TO NHLONGA RESERVE, PROCEED TO KWADBUSH RESERVE, TURN WITH D1722 TO RESERVE, PROCEED TO KWADUVELA RESERVE PROCEED TO THULASIZWEVCEZA HOSPITAL, PROCEED TO MHONGOZINI SCHOOL PROCEED TO KWADUVELA LOADING PROCEED TO P487, TURN RIGHT TO JOIN R34, AND TURN RIGHT TOWARDS VRYHEID, AND TURN LEFT TO JOIN R33 TURN RIGHT PROCEED TO JOIN N11 PROCEED TO VOLKRUST PROCEED TO R33, PROCEED TO N3, PROCEED TO M2 PROCEED TO JOIN RISSIK STREET PROCEED TO PARK CITY RANK, LOADING AND OFF LOADING ALONG THE ROAD AND TURN BACK TO ULUNDI USING THE SAME ROUTE.



LGKZNG33-2022-NOV

	Applicant: BT KHULU		
	ID NO. 6201195677081 Association: MAHLABATHINI-ULUNDI TRANS. ASSOCIATION	4)	Applicant Address: P.O BOX 814 ULUNDI 3838
	Existing Licence Holder: NOT APPLICABLE ID NO. NOT APPLICABLE	6)	Existing Licence Holder Address: NOT APPLICABLE
7)	Type of application: ADD AUTHORISATIONS/ROUTES	8)	Operating Licence Number: LGKZN0803001510
9)	Vehicle Type: MINIBUS	10)	1 X 15 (SEATED) + 0 (STANDING)
11)	Region: ZULULAND		
12.1	KZPRERC2797030 - ULUNDI TO MABEDLANA (LOCAL) FROM ULUNDI PLAZA TAXI RANK TURN RIGHT TO JOIN PRINCESS MAGOGO GUMEDE STREET WHICH BECOMES UMKHULUTSHANE STREET AND TURN T LOADING AND OFFLOADING ALONG THE ROAD, TURN RIGHT ON THE RESEF OFFLOADING ALONG THE ROAD AND TURN BACK TO ULUNDI PLAZA TAXI RA	TO JOIN RVOIR TA	P734 ROAD TO NDLOVANE HIGH SCHOOL ROAD.GO STRAIGHT, ANKS TOWARDS MHLAHLANE RESERVE LOADING AND
12.2	KZPRERC2797079 - ULUNDI TO MKHAZANA (LOCAL) FROM ULUNDI PLAZA TAXI RANK TURN RIGHT TO JOIN PRINCESS MAGOGO LOADING ALONG THE ROAD STRAIGHT AND PASS MAQHINGA HIGH SCHOOL BACK TOWARDS WHITE UMFOLOZI BRIDGE TOWARDS KWAMJIBHA RESERV ROUTE.	_ TURN F	RIGHT TOWARDS GODLUMKHONTO PRIMARY SCHOOL AND TURN
12.3	KZPRERC2797128 - ULUNDI TO UNIT A (LOCAL) FROM ULUNDI PLAZA TAXI RANK TURN RIGHT TO JOIN PRINCESS MAGOGO MNYAMANA ROAD TURN LEFT TO JOIN MFOLOZI STREET AND TURN BACK T		
12.4	KZPRERC2797177 - ULUNDI TO UNIT C & D (LOCAL) FROM ULUNDI PLAZA TAXI RANK TURN RIGHT TO JOIN PRINCESS MAGOGO PASS UNIT C LOADING AND OFF LOADING ALONG THE ROAD PASS, PRINCE SECTION D AND TURN LEFT TO JOIN DR. DENNIS MADIDE STREET PROCEEL THE ROAD TURN RIGHT TO JON F.T MDLALOSE STREET LOADING AND OFF I USING THE SAME ROUTE.	DABULA DING TO	MANZI SCHOOL TURN RIGHT TO JOIN KING SHAKA STREET TO EMTHONJANENI STREET LOADING AND OFF LOADING ALONG
12.5	KZPRERC2797226 - ULUNDI TO MASHONA (LOCAL) FROM ULUNDI PLAZA TAXI RANK TURN RIGHT TO JOIN PRINCESS MAGOGO LOADING ALONG THE ROAD, PASS MAHLABATHINI PRIMARY SCHOOL TURN PROCEED TO ST. FRANCIS HOSPITAL AND TURN BACK TO ULUNDI PLAZA TA	RIGHT T	O JOIN P702 LOADING AND OFF LOADING ALONG THE ROAD
12.6	KZPRERC2797275 - ULUNDI TO NKONJENI (LOCAL) FROM ULUNDI PLAZA TAXI RANK TURN RIGHT TO JOIN PRINCESS MAGOGO JOIN P244MAYIWANE-MASHONA JUNCTION TURN RIGHT WITH D1721 TO NK PROCEED TO KWAPHINDANGENE RESERVE LOADING AND OFF LOADING AL LOADING ALLONG THE ROAD, PROCEED WITH D1717 TO VEZUNYAWO AND N RANK USING THE SAME ROUTE.	ONJENI ONG TH	HOSPITAL LOADING AND OFF LOADING ALONG THE ROAD IE ROAD, PROCEED TO KWANGILAZI STORE LOADING AND OFF
12.7	KZPRERC2797324 - ULUNDI TO NHLAZATSHE (LOCAL) FROM ULUNDI PLAZA TAXI RANK TURN RIGHT TO JOIN PRINCESS MAGOGO LEFT WITH P244 PROCEED TO MHLAHLANE RESERVE LOADING AND OFF LO NHLAZATSHE RESERVE LOADING AND OFF LOADING ALONG THE ROAD AND	ADING A	ALONG THE ROAD, PASS THWASANE HIGH SCHOOL PROCEED TO
12.8	KZPRERC2797373 - ULUNDI TO XOLO \ LOMO (LOCAL) FROM ULUNDI PLAZA TAXI RANK TURN RIGHT TO JOIN PRINCESS MAGOGO RIGHT TO JOIN P702 PROCEED AND PASS MASHONA, PASS ST FRANSIS, PA ROAD AND PROCEED TO XOLO LOADING AND OFF LOADING ALONG THE RO ALONG THE ROAD AND TURN LEFT TO XASANA RESERVE LOADING AND OFI LOMO RESERVE LOADING AND OFF LOADING ALONG THE ROAD , PROCEED PROCEED WITH P702 AND PASS LOMO CLINIC LOADING AND OFF LOADING AND WITHP702 LOADING AND OFF LOADING ALONG THE ROAD AND TURN BACK	SS KWA' DAD PRO F LOADII TO ISIPH ALONG 1	VUTHELA RESERVE, LOADING AND OFF LOADING ALONG THE OCEED TO ISPHIVA RESERVELLOMO LOADING AND OFF LOADING NG ALONG THE ROAD.AND TURN BACK TO P702 PROCEED TO HIVA RESERVE LOADING AND OFF LOADING ALONG THE ROAD ITHE ROAD AND PASS MTHUNZIWOXOLO SCHOOL PROCEED
12.9	KZPRERC2797422 - ULUNDI TO NTANDAKUWELA (LOCAL). FROM ULUNDI PLAZA TAXI RANK TURN RIGHT TO JOIN PRINCESS MAGOGO RIGHT TO JOIN P702 AND PROCEED TO NTANDAKUWELA RESERVE LOADING RESERVE LOADING AND OFF LOADING ALONG THE ROAD, PROCEED TO SAI ALONG THE ROAD AND TURN BACK TO ULUNDI –PLAZA TAXI RANK USING TH	G AND O NGOYAN	FF LOADING ALONG THE ROAD, PROCEED TO MANEKWANE IE RESERVE LOADING AND OFF LOADING AND OFF LOADING
12.10	KZPRERC2797471 - ULUNDI TO WELA (LOCAL) FROM ULUNDI-PLAZA TAXI RANK TURN RIGHT TO JOIN PRINCESS MAGOOG(WITH P702 AND TURN RIGHT TO WELA RESERVE LOADING AND OFF LOADIN WITH SAME ROUTE TO ULUNDI-PLAZA TAXI RANK.		
12.11	KZPRERC2797520 - ULUNDI TO ZONDELA (LOCAL) FROM ULUNDI – PLAZA TAXI RANK TURN LEFT TO JOIN PRINCESS MAGOGO JOIN KING MPANDE STREET, PASS KING MAGEBA PUBLIC SCHOOL AND BAC		
12.12	KZPRERC2797569 - ULUNDI TO THOKOZA (LOCAL) FROM ULUNDI – PLAZA TAXI RANK TURN RIGHT TO JOIN PRINCESS MAGOG KING CETSHWAYO HIGHWAYP700 TURN RIGHT TOWARDS THENGISANGAY LOADING ALONG THE ROAD PROCEED TO THOKOZA RESERVE AND RETURN	E PRIMA	RY SCHOOL AND PASS THOKOZA STORE LOADING AND OFF
12.13	KZPRERC2797618 - ULUNDI TO EZIHLABENI (LOCAL) FROM ULUNDI-PLAZA TAXI RANK TURN RIGHT TO JOIN PRINCESS MAGOGO JOIN KING CETSHWAYO/P700 PASS ONDINI MUSEUM TURN LEFT TO NDAYIN ULUNDI PLAZA TAXI RANK WITH SAME ROUTE.		



LGKZNG33-2022-NOV

REGION: ALL

KZPRERC2797667 - ULUNDI TO NHLUNGWANE (LOCAL)
FROM ULUNDI - PLAZA TAXI RANK TURN RIGHT TO JOIN PRINCESS MAGOGO AND TURN LEFT TO JOIN KING CETSHWAYO HIGHWAY \P700 PASS
NQUNQE PRIMARY SCHOOL, PASS MLABA TRIBAL AUTHORITY SCHOOL, TURN LEFT TO NTILINGWE RESERVE LOADING AND OFF LOADING ALONG
THE ROAD AND TURN BACK TO P700 TURN LEFT TO KWATHUTHU, PROCEED TO NKONJANE LOADING AND OFF LOADING ALONG THE ROAD, AND
TURN BACK TO P700, TURN LEFT TO NTABANKULU RESERVE LOADING AND OFF LOADING ALONG THE ROAD. TURN BACK TO P700 PROCEED TO
DINDI RESERVE WITH P700 LOADING AND OFF LOADING ALONG THE ROAD ,TURN RIGHT WITH D1702 TO NJOMELWANE RESERVE LOADING AND OFF
LOADING ALONG THE ROAD AND TURN BACK TO P700 PROCEED AND PASS NHLUNGWANE HIGH SCHOOL TURN LEFT TO ZILULWANE RESERVE
LOADING ALONG THE ROAD AND BACK TO P700 PROCEED AND TURN RIGHT WITH D1733 TO NOULWANE RESERVE LOADING AND OFF
LOADING ALONG THE ROAD AND BACK TO P700 PROCEED AND TURN LEFT WITH HLUSHWANA PRIMARY SCHOOL TO BHEKIMBAZO RESERVE AND
BACK TO ULUNDI-PLAZA TAXI RANK USING THE SAME ROUTE. 12.14

12.15 KZPRERC2797716 - ULUNDI TO OKHUKHO (LOCAL)

BACK TO ULUNDI-PLAZA TAXI RANK USING THE SAME ROUTE

FROM ULUNDI PLAZA TAXI RANK TURN RIGHT TO JOIN PRINCESS MAGOGO STREET, AND TURN LEFT TO JOIN KING DINIZULU HIGHWAY AND TURN LEFT TO KING CETSHWAYO\P700 PASS MGABABA RESERVE LOADING AND OFF LOADING ALONG THE ROAD PROCEED TO OKHUKHO MINE AND TURN BACK TO ULUNDI PLAZA TAXI RANK USING THE SAME ROUTE.

12.16

KZPRERC2797765 - ULUNDI TO DUMANENI (LOCAL) FROM ULUNDI PLAZA TAXI RANK TURN RIGHT TO JOIN PRINCESS MAGOGO STREET AND TURN LEFT TO KING CETSHWAYO\P700 AND TURN RIGHT TO DUMANENI RESERVE LOADING AND OFF LOADING ALONG THE ROAD PASS TSHENILOLWAZI SCHOOL PROCEED TO DUMANENI AND PASS KWAMAYISE STORE AND PROCEED TO EKUJULENI SCHOOL AND TURN BACK TO ULUNDI-PLAZA TAXI RANK USING THE SAME ROUTE

KZPRERC2797814 - ULUNDI TO HLOPHEKHULU (LOCAL) 12.17

FROM ULUNDI-PLAZA TAXI RANK TURN RIGHT TO PRINCESS MAGOGO STREET AND TURN LEFT TO KING DINIZULU HIGHWAY AND TURN LEFT TO KING CETSHWAYO AND TURN LEFT WITH D1700 PROCEED TO HLOPHEKHULU TURN RIGHT TO D1715 PASS KWAGIJIMA STORE AND TURN BACK AND TURN BACK AND TURN BACK AT HLOPHEKHULU RESERVE AND TURN BACK TO ULUNDI-PLAZA TAXI RANK USING THE SAME ROUTE.

12.18

KZPRERC2797863 - ULUNDI TO KWACEZA (LOCAL)
FROM ULUNDI PLAZA TAXI RANK ASSOCIATION TURN RIGHT TO JOIN PRINCESS MAGOGO STREET AND TURN RIGHT TO JOIN KING DINUZULU
HIGHWAY PROCEED TO JOIN P522,PROCEED TO MADAKA RESERVE LOADING AND OFF LOADING ALONG THE ROAD, PROCEED TO NDINDE RESERVE
LOADING AND OFF LOADING ALONG THE ROAD, PROCEED TO MAME RESERVE, LOADING AND OFF LOADING ALONG THE ROAD PROCEED WITH
P52/R66 AND TURN LEFT WITH P487 TO KWACEZA PROCEED TO PHANGODE RESERVE LOADING AND OFF LOADIND ALONG THE ROAD, PROCEED
TO EZIMFABENI RESERVE LOADING AND OFF LOADING ALONG THE ROAD, PROCEED ROAD, PROCEED TO DAMBA RESERVE LOADING AND OFF LOADING ALONG THE ROAD, PROCEED TO MILONGA RESERVE LOADING AND OFF LOADING AND HOSPITAL AND TURN BACK TO CEZA HOSPITAL, PROCEED TO MPHONGOZINI SCHOOL LOADING AND OFF LOADING ALONG THE ROAD AND BACK TO ULUNDI PLAZA TAXI RANK USING THE SAME ROUTE.

12.19

KZPRERC2797912 - ULUNDI TO ISITETEMUN IDLEBE (LOCAL)
FROM ULUNDI-TAXI RANK AND TURN RIGHT TO JOIN PRINCESS MAGOGO STREET AND TURN RIGHT TO JOIN KING DINIZULU HIGHWAY AND TURN
LEFT TO JOIN P244 AND PROCEED PASS NKONJENI AREA, AND PROCEED TO MHLAHLANE RESERVE AND TURN RIGHT TO JOIN P704 PROCEED TO
KWAMAHLEZA RESERVE AND TURN RIGHT TO JOIN 2292, PROCEED TO GOQO RESERVE, PROCEED TO KWANGENETSHENI RESERVE AND TURN BACK
TO JOIN P704, PROCEED AND PASS IDLEBE STORE AND TURN RIGHT TO D1718, PASS IDLEBE SCHOOL AND TURN RIGHT WITH 2293 PROCEED TO
OGODWENI RESERVE PROCEED TO D1718 AND TURN RIGHT WITH P704 PASS MWELASE PRIMARY SCHOOL PROCEED TO MLOVU RESERVE AND
TURN BACK WITH P704 AND TURN RIGHT WITH D1719 TO ISITETEMU RESERVE LOADING AND OFF LOADING ALONG THE ROAD AND TURN BACK TO
ULUNDI -PLAZA TAXI RANK USING THE SAME ROUTE.

12.20 KZPRERC2797961 - ULUNDI TO OSUTHU (LOCAL)

TO FROM ULUNDI PLAZA TAXI RANK TURN RIGHT TO JOIN PRINCESS MAGOGO STREET AND TURN RIGHT TO JOIN KING DINIZULU HIGHWAY PROCEED TO P522 PASS NDINDE RESERVE PROCEED PASS KWAMAME TURN LEFT WITH D1820 TO OSUTU RESERVE LOADING AND OFF LOADING ALONG THE ROAD PROCEED PASS SONKESHANA PRIMARY SCHOOL LOADING AND OFF LOADING ALONG THE ROAD ,PROCEED AND PASS OSUTHU SCHOOL LOADING AND OFF LOADING ALONG THE ROAD PROCEED AND PASS QUEEN KAMSWELI SCHOOL LOADING AND OFF LOADING ALONG THE ROAD AND PROCEED TO OSUTHU TAXI RANK LOADING AND OFF LOADING ALONG THE ROAD AND TURN BACK TO ULUNDI PLAZA TAXI RANK USING THE SAME ROUTE

12.21

KZPRERC2798010 - ULUNDI TO ESIGODIPHOLA (LOCAL)
FROM ULUNDI PLAZA TAXI RANK AND TURN RIGHT TO JOIN PRINCESS MAGOGO STREET AND TURN LEFT TO JOIN KING DINIZULU HIGHWAY AND
TURN RIGHT TO JOIN R34 LOADING AND OFF LOADING ALONG THE ROAD PROCEED AND PASS MAKHOSINI RESERVE AND TURN RIGHT TO
LANDULWAZI PRIMARY SCHOOL AND PROCEED TO ESIGODIPHOLA RESERVE LOADING AND OFF LOADING ALONG THE ROAD, PROCEED AND PASS
LANDULWAZI PRIMARY SCHOOL LOADING AND OFF LOADING ALONG THE ROAD AND TURN BACK TO ULUNDI PLAZA TAXI RANK USING THE SAME ROUTE DETAILED

KZPRERC2798059 - ULUNDI TO DENNY DALTON (LOCAL) FROM ULUNDI PLAZA TAXI RANK AND TURN RIGHT TO JOIN PRINCESS MAGOGO STREET AND TURN LEFT TO JOIN KING DINIZULU HIGHWAY PROCEED TO ULUNDI 19 WITH P52 AND TURN HIGHT TO JOIN PHINCESS MAGGIGS STREET AND TURN LEFT TO JOIN KING DINIZULU HIGHWAY
PROCEED TO ULUNDI 19 WITH P52 AND TURN RIGHT TO JOIN R34, PROCEED TO EMAKHOSINI RESERVE LOADING AND OFF LOADING ALLONG THE
PROCEED AND CROSS MAPHOMA BRIDGE PASS MPOFAZANA CRÈCHE PROCEED TO P47 AND TURN RIGHT TO DENNY DALTON PASS MDUMEZWENI
STORE LOADING AND OFF LOADING ALONG THE ROAD PROCEED AND TURN RIGHT WITH PASS BUHLEBELANGA SCHOOL LOADING AND OFF
LOADING ALONG THE ROAD AND TURN LEFT PASS MPUNGAMHLOPHE POLICE STATION LOADING AND OFF LOADING ALONG THE ROAD PASS
PENTECOSTAL CHURCH LOADING AND OFF LOADING ALONG THE ROAD PROCEED WITH D 3142 LOADING AND OFF LOADING ALONG THE ROAD AND TURN LEFT WITH D 3144 PROCEED TO EZIBOMVU RESERVE AND TURN BACK TO ULUNDI-PLAZA TAXI RANK USING THE SAME ROUTE

12.23

KZPRERC2798108 - ULUNDI TO BABANANGO (LOCAL DISTANCE)
FROM ULUNDI – PLAZA TAXI RANK AND TURN RIGHT TO JOIN PRINCESS MAGOGO STREET AND TURN LEFT TO JOIN KING DINIZULU HIGHWAY, AND
PROCEED TO ULUNDI 19 WITH R 66 TO JOIN R34 PASS EMAKHOSINI RESERVE AND TURN LEFT TO BABANANGO RESERVE WITH P432 LOADING AND
OFF LOADING ALONG THE ROAD PROCEED WITH P432 TO BABANAGO PASS KONINGSDAL FARM PROCEED AND CROSS MPEMBENI BRIDGE
PROCEED TO P250,LOADING AND OFF LOADING ALONG THE ROAD TURN RIGHT TO JOIN P48 PROCEED TO BABANANGO LOADING AND OFF LOADING ALONG THE ROAD, PASS BABANANGO VILLAGE PROCEED TO BABANANGO TAXI RANK AND TURN BACK TO ULUNDI -PLAZA TAXI RANK USING THE

KZPRERC2798157 - ULUNDI VIA KWACEZA TO VRYHEID (LONG DISTANCE) 12.24

FROM ULUNDI-PLAZA TAXI RANK TURN RIGHT TO JOIN PRINCESS MAGOGO STREET AND TURN RIGHT TO JOIN KING DINIZULU HIGHWAY PROCEED TO JOIN P522, PROCEED TO MADAKA RESERVE LOADING AND OFF LOADING ALONG THE ROAD, PROCEED TO NDINDE RESERVE LOADING AND OFF LOADING ALONG THE ROAD, PROCEED TO MAME RESERVE, LOADING AND OFF LOADING ALONG THE ROAD PROCEED WITH P522\ R66 AND TURN LOADING ALONG THE HOAD, PROCEED TO MAME RESERVE, LOADING AND OFF LOADING ALONG THE HOAD PROCEED WITH PS221 466 AND TURN LEFT TO KWA-CEZA PROCEED TO PHANGODE RESERVE, LOADING AND OFF LOADING ALONG THE ROAD, PROCEED TO EZIMFABENI RESERVE, LOADING AND OFF LOADING ALONG THE ROAD, PROCEED TO DAMBA RESERVE LOADING ALONG THE ROAD, PROCEED TO DAMBA RESERVE LOADING AND OFF LOADING ALONG THE ROAD, PROCEED TO NHLONGA RESERVE LOADING AND OFF LOADING ALONG THE ROAD, PROCEED TO KWA-BRUSH RESERVE LOADING AND OFF LOADING AND TURN BACK TO KWADUVELA USING THE SAME ROUTE.

12.25



12.26	KZPRERC2798304 - ULUNDI TO DUNDEE (LONG DISTANCE) FROM ULUNDI TAXI RANK TURN RIGHT TO JOIN PRINCESS MAGOGO AND TURN LEFT TO JOIN KING DINIZULU HIGHWAY JOIN R66, PROCEED TO ULUNDI19 AND TURN RIGHT TO JOIN R34 PROCEED AND TURN LEFT TO JOIN R33, TURN LEFT AND PROCEED WITH R33 TO DUNDEE AND TURN RIGHT TAXI RANK. OFFLOAD AND LOAD PASSENGERS BACK TO ULUNDI USING THE SAME ROUTE.
12.27	KZPRERC2798353 - ULUNDI TO NEWCASTLE (LONG DISTANCE) FROM ULUNDI PLAZA TAXI RANK TURN RIGHT TO JOIN PRINCESS MAGOGO TURN LEFT TO JOIN KING DINUZULU HIGHWAY JOIN R66 TURN RIGHT TO JOIN R34 PROCEED AND TURN LEFT TO JOIN R 33 AND TURN LEFT PROCEED AND TURN RIGHT AT BLOOD RIVER INTERSECTION, PROCEED TURN LEFT TO JOIN P483 TURN LEFT TO JOIN N11 TURN RIGHT TO JOIN ALLEN STREET JOIN MURCHISON STREET AND TURN TO NEWCASTLE TAXI RANK USING VOORTREKKER STREET DROP PASSENGERS, PICK UP PASSENGERS AND RETURN TO ULUNDI USING THE SAME ROUTE.
12.28	KZPRERC2798402 - ULUNDI TO LADYSMITH (LONG DISTANCE) FROM ULUNDI TAXI RANK TURN RIGHT TO JOIN PRINCESS MAGOGO STREET, TURN LEFT TO JOIN KING DINUZULU HIGHWAY, PROCEED TO ULUNDI 19 TURN RIGHT TO JOIN R34, PROCEED TO R33, PROCEED TO DUNDEE PROCEED TO R602, PROCEED TO N11 BECOMING NEWCASTLE ROAD, PROCEED TO LADYSMITH TAXI RANK ON QUEEN STREET OFF LOADING AND LOADING AND BACK TO ULUNDI USING THE SAME ROUTE.
12.29	KZPRERC2798206 - ULUNDI VIA KWADUVELA TO JOHANNESBURG (LONG DISTANCE) FROM ULUNDI TAXI RANK TURN RIGHT TO JOIN PRINCESS MAGGGO STREET AND TURN RIGHT TO JOIN KING DINIZULU HIGHWAY AND TURN LEFT TO JOIN P522 PROCEED TO MADAKA RESERVE, PROCEED TO MAME RESERVE, PROCEED WITH P522\R66 AND TURN LEFT TO P487 TO KWACEZA PROCEED TO PHANGODE RESERVE, PROCEED TO EZIMFABENI RESERVE, PROCEED TO DLABANE RESERVE PROCEED, TO DAMBA RESERVE PROCEED TO NHLONGA RESERVE, PROCEED TO KWABRUSH RESERVE, TURN WITH D1722 TO RESERVE, PROCEED TO KWADUVELA RESERVE PROCEED TO THULASIZWE\CEZA HOSPITAL, PROCEED TO MHONGOZINI SCHOOL PROCEED TO KWADUVELA LOADING PROCEED TO P487, TURN RIGHT TO JOIN R34, AND TURN RIGHT TOWARDS VRYHEID, AND TURN LEFT TO JOIN R33 TURN RIGHT PROCEED TO JOIN N11 PROCEED TO VOLKRUST PROCEED TO R23, PROCEED TO N3, PROCEED TO M2 PROCEED TO JOIN RISSIK STREET PROCEED TO PARK CITY RANK, LOADING AND OFF LOADING ALONG THE ROAD AND TURN BACK TO ULUNDI USING THE SAME ROUTE.



LGKZNG33-2022-NOV

3)	Application Number: APP0143039	2)	Gazette Number: LGKZNG33-2022-NOV
		-,	
	Applicant: MW ZULU ID NO. 7803305667081 Association: MAHLABATHINI-ULUNDI TRANS. ASSOCIATION	4)	Applicant Address: P O BOX 115 ULUNDI 3838
	Existing Licence Holder: NOT APPLICABLE ID NO. NOT APPLICABLE	6)	Existing Licence Holder Address: NOT APPLICABLE
,	Type of application: ADD AUTHORISATIONS/ROUTES	8)	Operating Licence Number: LGKZN0803000875
9)	Vehicle Type: MINIBUS	10)	1 X 15 (SEATED) + 0 (STANDING)
11)	Region: ZULULAND		
12.1	KZPRERC2797030 - ULUNDI TO MABEDLANA (LOCAL) FROM ULUNDI PLAZA TAXI RANK TURN RIGHT TO JOIN PRINCESS MAGOGO GUMEDE STREET WHICH BECOMES UMKHULUTSHANE STREET AND TURN ' LOADING AND OFFLOADING ALONG THE ROAD, TURN RIGHT ON THE RESE OFFLOADING ALONG THE ROAD AND TURN BACK TO ULUNDI PLAZA TAXI R	TO JOIN RVOIR T	P734 ROAD TO NDLOVANE HIGH SCHOOL ROAD.GO STRAIGHT, ANKS TOWARDS MHLAHLANE RESERVE LOADING AND
12.2	KZPRERC2797079 - ULUNDI TO MKHAZANA (LOCAL) FROM ULUNDI PLAZA TAXI RANK TURN RIGHT TO JOIN PRINCESS MAGOGO CROSS KING DINIZULU STRAIGHT TO MKHAZANE LOADING AND OFF- LOADING ALONG THE ROAD STRAIGHT AND PASS MAQHINGA HIGH SCHOOL TURN RIGHT TOWARDS GODLUMKHONTO PRIMARY SCHOOL AND TURN BACK TOWARDS WHITE UMFOLOZI BRIDGE TOWARDS KWAMJIBHA RESERVE AND TURN BACK TO ULUNDI PLAZA TAXI RANK USING THE SAME ROUTE.		
12.3	KZPRERC2797128 - ULUNDI TO UNIT A (LOCAL) FROM ULUNDI PLAZA TAXI RANK TURN RIGHT TO JOIN PRINCESS MAGOGO MNYAMANA ROAD TURN LEFT TO JOIN MFOLOZI STREET AND TURN BACK T		
12.4	KZPRERC2797177 - ULUNDI TO UNIT C & D (LOCAL) FROM ULUNDI PLAZA TAXI RANK TURN RIGHT TO JOIN PRINCESS MAGOGO STREET AND TURN LEFT JOIN KING ZWELITHINI STREET PROCEED AND PASS UNIT C LOADING AND OFF LOADING ALONG THE ROAD PASS, PRINCE DABULAMANZI SCHOOL TURN RIGHT TO JOIN KING SHAKA STREET TO SECTION D AND TURN LEFT TO JOIN DR. DENNIS MADIDE STREET PROCEEDING TO EMTHONJANENI STREET LOADING AND OFF LOADING ALONG THE ROAD TURN RIGHT TO JON F.T MDLALOSE STREET LOADING AND OFF LOADING ALONG THE ROAD. TURN BACK TO ULUNDI PLAZA TAXI RANK USING THE SAME ROUTE.		
12.5	KZPRERC2797226 - ULUNDI TO MASHONA (LOCAL) FROM ULUNDI PLAZA TAXI RANK TURN RIGHT TO JOIN PRINCESS MAGOGO LOADING ALONG THE ROAD, PASS MAHLABATHINI PRIMARY SCHOOL TURN PROCEED TO ST. FRANCIS HOSPITAL AND TURN BACK TO ULUNDI PLAZA TA	RIGHT	TO JOIN P702 LOADING AND OFF LOADING ALONG THE ROAD
12.6	KZPRERC2797275 - ULUNDI TO NKONJENI (LOCAL) FROM ULUNDI PLAZA TAXI RANK TURN RIGHT TO JOIN PRINCESS MAGOGO JOIN P2441MAYIWANE-MASHONA JUNCTION TURN RIGHT WITH D1721 TO NK PROCEED TO KWAPHINDANGENE RESERVE LOADING AND OFF LOADING AL LOADING ALONG THE ROAD, PROCEED WITH D1717 TO VEZUNYAWO AND RANK USING THE SAME ROUTE.	ONJENI ONG TH	HOSPITAL LOADING AND OFF LOADING ALONG THE ROAD HE ROAD, PROCEED TO KWANGILAZI STORE LOADING AND OFF
12.7	KZPRERC2797324 - ULUNDI TO NHLAZATSHE (LOCAL) FROM ULUNDI PLAZA TAXI RANK TURN RIGHT TO JOIN PRINCESS MAGOGO LEFT WITH P244 PROCEED TO MHLAHLANE RESERVE LOADING AND OFF LO NHLAZATSHE RESERVE LOADING AND OFF LOADING ALONG THE ROAD ANI	DADING	ALONG THE ROAD, PASS THWASANE HIGH SCHOOL PROCEED TO
12.8	KZPRERC2797373 - ULUNDI TO XOLO \ LOMO (LOCAL) FROM ULUNDI PLAZA TAXI RANK TURN RIGHT TO JOIN PRINCESS MAGOGO RIGHT TO JOIN P702 PROCEED AND PASS MASHONA, PASS ST FRANSIS, PA ROAD AND PROCEED TO XOLO LOADING AND OFF LOADING ALONG THE R ALONG THE ROAD AND TURN LEFT TO XASANA RESERVE LOADING AND OF LOMO RESERVE LOADING AND OFF LOADING ALONG THE ROAD, PROCEED PROCEED WITH P702 AND PASS LOMO CLINIC LOADING AND OFF LOADING WITHP702 LOADING AND OFF LOADING ALONG THE ROAD AND TURN BACK	SS KWA DAD PR F LOADI TO ISIP ALONG	NUTHELA RESERVE, LOADING AND OFF LOADING ALONG THE OCEED TO ISPHIVA RESERVELOMO LOADING AND OFF LOADING ING ALONG THE ROAD.AND TURN BACK TO P702 PROCEED TO HIVA RESERVE LOADING AND OFF LOADING ALONG THE ROAD THE ROAD AND PASS MTHUNZIWOXOLO SCHOOL PROCEED
12.9	KZPRERC2797422 - ULUNDI TO NTANDAKUWELA (LOCAL). FROM ULUNDI PLAZA TAXI RANK TURN RIGHT TO JOIN PRINCESS MAGOGO RIGHT TO JOIN P702 AND PROCEED TO NTANDAKUWELA RESERVE LOADIN RESERVE LOADING AND OFF LOADING ALONG THE ROAD, PROCEED TO SA ALONG THE ROAD AND TURN BACK TO ULUNDI –PLAZA TAXI RANK USING T	g and c Ngoyai	OFF LOADING ALONG THE ROAD, PROCEED TO MANEKWANE NE RESERVE LOADING AND OFF LOADING AND OFF LOADING
12.10	KZPRERC2797471 - ULUNDI TO WELA (LOCAL) FROM ULUNDI-PLAZA TAXI RANK TURN RIGHT TO JOIN PRINCESS MAGOOG WITH P702 AND TURN RIGHT TO WELA RESERVE LOADING AND OFF LOADIN WITH SAME ROUTE TO ULUNDI-PLAZA TAXI RANK.		
12.11	KZPRERC2797520 - ULUNDI TO ZONDELA (LOCAL) FROM ULUNDI – PLAZA TAXI RANK TURN LEFT TO JOIN PRINCESS MAGOGO JOIN KING MPANDE STREET, PASS KING MAGEBA PUBLIC SCHOOL AND BAC		
12.12	KZPRERC2797569 - ULUNDI TO THOKOZA (LOCAL) FROM ULUNDI – PLAZA TAXI RANK TURN RIGHT TO JOIN PRINCESS MAGOG KING CETSHWAYO HIGHWAYYP700 TURN RIGHT TOWARDS THENGISANGAY LOADING ALONG THE ROAD PROCEED TO THOKOZA RESERVE AND RETUR	E PRIMA	RY SCHOOL AND PASS THOKOZA STORE LOADING AND OFF
12.13	KZPRERC2797618 - ULUNDI TO EZIHLABENI (LOCAL) FROM ULUNDI-PLAZA TAXI RANK TURN RIGHT TO JOIN PRINCESS MAGOGO JOIN KING CETSHWAYO\P700 PASS ONDINI MUSEUM TURN LEFT TO NDAYIN ULUNDI PLAZA TAXI RANK WITH SAME ROUTE.		



LGKZNG33-2022-NOV

REGION: ALL

12.14

KZPRERC2797667 - ULUNDI TO NHLUNGWANE (LOCAL)
FROM ULUNDI - PLAZA TAXI RANK TURN RIGHT TO JOIN PRINCESS MAGOGO AND TURN LEFT TO JOIN KING CETSHWAYO HIGHWAY \P700 PASS
NQUNQE PRIMARY SCHOOL, PASS MLABA TRIBAL AUTHORITY SCHOOL, TURN LEFT TO NTILINGWE RESERVE LOADING AND OFF LOADING ALONG
THE ROAD AND TURN BACK TO P700 TURN LEFT TO KWATHUTHU, PROCEED TO NKONJANE LOADING AND OFF LOADING ALONG THE ROAD, AND
TURN BACK TO P700, TURN LEFT TO NTABANKULU RESERVE LOADING AND OFF LOADING ALONG THE ROAD. TURN BACK TO P700 PROCEED TO
DINDI RESERVE WITH P700 LOADING AND OFF LOADING ALONG THE ROAD, TURN RIGHT WITH D1702 TO NJOMELWANE RESERVE LOADING AND OFF
LOADING ALONG THE ROAD AND TURN BACK TO P700 PROCEED AND PASS NHLUNGWANE HIGH SCHOOL TURN LEFT TO ZILULWANE RESERVE
LOADING ALONG THE ROAD AND BACK TO P700 PROCEED AND TURN RIGHT WITH D1733 TO NOULWANE RESERVE LOADING AND OFF
LOADING ALONG THE ROAD AND BACK TO P700 PROCEED AND TURN LEFT WITH HLUSHWANA PRIMARY SCHOOL TO BHEKIMBAZO RESERVE AND
BACK TO ULUNDI-PLAZA TAXI RANK USING THE SAME ROUTE. BACK TO ULUNDI-PLAZA TAXI RANK USING THE SAME ROUTE

12.15 KZPRERC2797716 - ULUNDI TO OKHUKHO (LOCAL)

FROM ULUNDI PLAZA TAXI RANK TURN RIGHT TO JOIN PRINCESS MAGOGO STREET, AND TURN LEFT TO JOIN KING DINIZULU HIGHWAY AND TURN LEFT TO KING CETSHWAYO\P700 PASS MGABABA RESERVE LOADING AND OFF LOADING ALONG THE ROAD PROCEED TO OKHUKHO MINE AND TURN BACK TO ULUNDI PLAZA TAXI RANK USING THE SAME ROUTE.

12.16

KZPRERC2797765 - ULUNDI TO DUMANENI (LOCAL) FROM ULUNDI PLAZA TAXI RANK TURN RIGHT TO JOIN PRINCESS MAGOGO STREET AND TURN LEFT TO KING CETSHWAYO\P700 AND TURN RIGHT TO DUMANENI RESERVE LOADING AND OFF LOADING ALONG THE ROAD PASS TSHENILOLWAZI SCHOOL PROCEED TO DUMANENI AND PASS KWAMAYISE STORE AND PROCEED TO EKUJULENI SCHOOL AND TURN BACK TO ULUNDI-PLAZA TAXI RANK USING THE SAME ROUTE

12.17 KZPRERC2797814 - ULUNDI TO HLOPHEKHULU (LOCAL)

FROM ULUNDI-PLAZA TAXI RANK TURN RIGHT TO PRINCESS MAGOGO STREET AND TURN LEFT TO KING DINIZULU HIGHWAY AND TURN LEFT TO KING CETSHWAYO AND TURN LEFT WITH D1700 PROCEED TO HLOPHEKHULU TURN RIGHT TO D1715 PASS KWAGIJIMA STORE AND TURN BACK AND TURN BACK AND TURN BACK AT HLOPHEKHULU RESERVE AND TURN BACK TO ULUNDI-PLAZA TAXI RANK USING THE SAME ROUTE.

12.18

KZPRERC2797863 - ULUNDI TO KWACEZA (LOCAL)
FROM ULUNDI PLAZA TAXI RANK ASSOCIATION TURN RIGHT TO JOIN PRINCESS MAGOGO STREET AND TURN RIGHT TO JOIN KING DINUZULU
HIGHWAY PROCEED TO JOIN P522,PROCEED TO MADAKA RESERVE LOADING AND OFF LOADING ALONG THE ROAD, PROCEED TO NDINDE RESERVE
LOADING AND OFF LOADING ALONG THE ROAD, PROCEED TO MAME RESERVE, LOADING AND OFF LOADING ALONG THE ROAD PROCEED WITH
P52/R66 AND TURN LEFT WITH P487 TO KWACEZA PROCEED TO PHANGODE RESERVE LOADING AND OFF LOADIND ALONG THE ROAD, PROCEED
TO EZIMFABENI RESERVE LOADING AND OFF LOADING ALONG THE ROAD, PROCEED ROAD, PROCEED TO DAMBA RESERVE LOADING AND OFF LOADING ALONG THE ROAD, PROCEED TO MILONGA RESERVE LOADING AND OFF LOADING AND HOSPITAL AND TURN BACK TO CEZA HOSPITAL, PROCEED TO MPHONGOZINI SCHOOL LOADING AND OFF LOADING ALONG THE ROAD AND BACK TO ULUNDI PLAZA TAXI RANK USING THE SAME ROUTE.

12.19

KZPRERC2797912 - ULUNDI TO ISITETEMUN IDLEBE (LOCAL)
FROM ULUNDI-TAXI RANK AND TURN RIGHT TO JOIN PRINCESS MAGOGO STREET AND TURN RIGHT TO JOIN KING DINIZULU HIGHWAY AND TURN
LEFT TO JOIN P244 AND PROCEED PASS NKONJENI AREA, AND PROCEED TO MHLAHLANE RESERVE AND TURN RIGHT TO JOIN P704 PROCEED TO
KWAMAHLEZA RESERVE AND TURN RIGHT TO JOIN 2292, PROCEED TO GOQO RESERVE, PROCEED TO KWANGENETSHENI RESERVE AND TURN BACK
TO JOIN P704, PROCEED AND PASS IDLEBE STORE AND TURN RIGHT TO D1718, PASS IDLEBE SCHOOL AND TURN RIGHT WITH 2293 PROCEED TO
OGODWENI RESERVE PROCEED TO D1718 AND TURN RIGHT WITH P704 PASS MWELASE PRIMARY SCHOOL PROCEED TO MLOVU RESERVE AND
TURN BACK WITH P704 AND TURN RIGHT WITH D1719 TO ISITETEMU RESERVE LOADING AND OFF LOADING ALONG THE ROAD AND TURN BACK TO
ULUNDI -PLAZA TAXI RANK USING THE SAME ROUTE.

12.20 KZPRERC2797961 - ULUNDI TO OSUTHU (LOCAL)

TO FROM ULUNDI PLAZA TAXI RANK TURN RIGHT TO JOIN PRINCESS MAGOGO STREET AND TURN RIGHT TO JOIN KING DINIZULU HIGHWAY PROCEED TO P522 PASS NDINDE RESERVE PROCEED PASS KWAMAME TURN LEFT WITH D1820 TO OSUTU RESERVE LOADING AND OFF LOADING ALONG THE ROAD PROCEED PASS SONKESHANA PRIMARY SCHOOL LOADING AND OFF LOADING ALONG THE ROAD ,PROCEED AND PASS OSUTHU SCHOOL LOADING AND OFF LOADING ALONG THE ROAD PROCEED AND PASS QUEEN KAMSWELI SCHOOL LOADING AND OFF LOADING ALONG THE ROAD AND PROCEED TO OSUTHU TAXI RANK LOADING AND OFF LOADING ALONG THE ROAD AND TURN BACK TO ULUNDI PLAZA TAXI RANK USING THE SAME ROUTE

12.21

KZPRERC2798010 - ULUNDI TO ESIGODIPHOLA (LOCAL)
FROM ULUNDI PLAZA TAXI RANK AND TURN RIGHT TO JOIN PRINCESS MAGOGO STREET AND TURN LEFT TO JOIN KING DINIZULU HIGHWAY AND
TURN RIGHT TO JOIN R34 LOADING AND OFF LOADING ALONG THE ROAD PROCEED AND PASS MAKHOSINI RESERVE AND TURN RIGHT TO
LANDULWAZI PRIMARY SCHOOL AND PROCEED TO ESIGODIPHOLA RESERVE LOADING AND OFF LOADING ALONG THE ROAD, PROCEED AND PASS
LANDULWAZI PRIMARY SCHOOL LOADING AND OFF LOADING ALONG THE ROAD AND TURN BACK TO ULUNDI PLAZA TAXI RANK USING THE SAME ROUTE DETAILED

KZPRERC2798059 - ULUNDI TO DENNY DALTON (LOCAL) FROM ULUNDI PLAZA TAXI RANK AND TURN RIGHT TO JOIN PRINCESS MAGOGO STREET AND TURN LEFT TO JOIN KING DINIZULU HIGHWAY PROCEED TO ULUNDI 19 WITH P52 AND TURN HIGHT TO JOIN PHINCESS MAGGIGS STREET AND TURN LEFT TO JOIN KING DINIZULU HIGHWAY
PROCEED TO ULUNDI 19 WITH P52 AND TURN RIGHT TO JOIN R34, PROCEED TO EMAKHOSINI RESERVE LOADING AND OFF LOADING ALLONG THE
PROCEED AND CROSS MAPHOMA BRIDGE PASS MPOFAZANA CRÈCHE PROCEED TO P47 AND TURN RIGHT TO DENNY DALTON PASS MDUMEZWENI
STORE LOADING AND OFF LOADING ALONG THE ROAD PROCEED AND TURN RIGHT WITH PASS BUHLEBELANGA SCHOOL LOADING AND OFF
LOADING ALONG THE ROAD AND TURN LEFT PASS MPUNGAMHLOPHE POLICE STATION LOADING AND OFF LOADING ALONG THE ROAD PASS
PENTECOSTAL CHURCH LOADING AND OFF LOADING ALONG THE ROAD PROCEED WITH D 3142 LOADING AND OFF LOADING ALONG THE ROAD AND TURN LEFT WITH D 3144 PROCEED TO EZIBOMVU RESERVE AND TURN BACK TO ULUNDI-PLAZA TAXI RANK USING THE SAME ROUTE

12.23

KZPRERC2798108 - ULUNDI TO BABANANGO (LOCAL DISTANCE)
FROM ULUNDI – PLAZA TAXI RANK AND TURN RIGHT TO JOIN PRINCESS MAGOGO STREET AND TURN LEFT TO JOIN KING DINIZULU HIGHWAY, AND
PROCEED TO ULUNDI 19 WITH R 66 TO JOIN R34 PASS EMAKHOSINI RESERVE AND TURN LEFT TO BABANANGO RESERVE WITH P432 LOADING AND
OFF LOADING ALONG THE ROAD PROCEED WITH P432 TO BABANAGO PASS KONINGSDAL FARM PROCEED AND CROSS MPEMBENI BRIDGE
PROCEED TO P250,LOADING AND OFF LOADING ALONG THE ROAD TURN RIGHT TO JOIN P48 PROCEED TO BABANANGO LOADING AND OFF LOADING ALONG THE ROAD, PASS BABANANGO VILLAGE PROCEED TO BABANANGO TAXI RANK AND TURN BACK TO ULUNDI -PLAZA TAXI RANK USING THE

KZPRERC2798157 - ULUNDI VIA KWACEZA TO VRYHEID (LONG DISTANCE) 12.24

FROM ULUNDI-PLAZA TAXI RANK TURN RIGHT TO JOIN PRINCESS MAGOGO STREET AND TURN RIGHT TO JOIN KING DINIZULU HIGHWAY PROCEED TO JOIN P522, PROCEED TO MADAKA RESERVE LOADING AND OFF LOADING ALONG THE ROAD, PROCEED TO NDINDE RESERVE LOADING AND OFF LOADING ALONG THE ROAD, PROCEED TO MAME RESERVE, LOADING AND OFF LOADING ALONG THE ROAD PROCEED WITH P522\ R66 AND TURN LOADING ALONG THE HOAD, PROCEED TO MAME RESERVE, LOADING AND OFF LOADING ALONG THE HOAD PROCEED WITH PS221 466 AND TURN LEFT TO KWA-CEZA PROCEED TO PHANGODE RESERVE, LOADING AND OFF LOADING ALONG THE ROAD, PROCEED TO EZIMFABENI RESERVE, LOADING AND OFF LOADING ALONG THE ROAD, PROCEED TO DAMBA RESERVE LOADING ALONG THE ROAD, PROCEED TO DAMBA RESERVE LOADING AND OFF LOADING ALONG THE ROAD, PROCEED TO NHLONGA RESERVE LOADING AND OFF LOADING ALONG THE ROAD, PROCEED TO KWA-BRUSH RESERVE LOADING AND OFF LOADING AND TURN BACK TO KWADUVELA USING THE SAME ROUTE.

12.25



LGKZNG33-2022-NOV

1	2.26	KZPRERC2798304 - ULUNDI TO DUNDEE (LONG DISTANCE) FROM ULUNDI TAXI RANK TURN RIGHT TO JOIN PRINCESS MAGOGO AND TURN LEFT TO JOIN KING DINIZULU HIGHWAY JOIN R66, PROCEED TO ULUNDII9 AND TURN RIGHT TO JOIN R34 PROCEED AND TURN LEFT TO JOIN R33, TURN LEFT AND PROCEED WITH R33 TO DUNDEE AND TURN RIGHT TAXI RANK. OFFLOAD AND LOAD PASSENGERS BACK TO ULUNDI USING THE SAME ROUTE.
1	2.27	KZPRERC2798353 - ULUNDI TO NEWCASTLE (LONG DISTANCE) FROM ULUNDI PLAZA TAXI RANK TURN RIGHT TO JOIN PRINCESS MAGOGO TURN LEFT TO JOIN KING DINUZULU HIGHWAY JOIN R66 TURN RIGHT TO JOIN R34 PROCEED AND TURN LEFT TO JOIN R 33 AND TURN LEFT PROCEED AND TURN RIGHT AT BLOOD RIVER INTERSECTION, PROCEED TURN LEFT TO JOIN P483 TURN LEFT TO JOIN N11 TURN RIGHT TO JOIN ALLEN STREET JOIN MURCHISON STREET AND TURN TO NEWCASTLE TAXI RANK USING VOORTREKKER STREET DROP PASSENGERS, PICK UP PASSENGERS AND RETURN TO ULUNDI USING THE SAME ROUTE.
1	2.28	KZPRERC2798402 - ULUNDI TO LADYSMITH (LONG DISTANCE) FROM ULUNDI TAXI RANK TURN RIGHT TO JOIN PRINCESS MAGOGO STREET, TURN LEFT TO JOIN KING DINUZULU HIGHWAY, PROCEED TO ULUNDI 19 TURN RIGHT TO JOIN R34, PROCEED TO R33, PROCEED TO DUNDEE PROCEED TO R602, PROCEED TO N11 BECOMING NEWCASTLE ROAD, PROCEED TO LADYSMITH TAXI RANK ON QUEEN STREET OFF LOADING AND LOADING AND BACK TO ULUNDI USING THE SAME ROUTE.
1	2.29	KZPRERC2798206 - ULUNDI VIA KWADUVELA TO JOHANNESBURG (LONG DISTANCE) FROM ULUNDI TAXI RANK TURN RIGHT TO JOIN PRINCESS MAGOGO STREET AND TURN RIGHT TO JOIN KING DINIZULU HIGHWAY AND TURN LEFT TO JOIN P522 PROCEED TO MADAKA RESERVE, PROCEED TO MAME RESERVE, PROCEED WITH P522YR66 AND TURN LEFT TO P487 TO KWACEZA PROCEED TO PHANGODE RESERVE, PROCEED TO EZIMFABENI RESERVE, PROCEED TO DLABANE RESERVE PROCEED, TO DAMBA RESERVE PROCEED TO NHLONGA RESERVE, PROCEED TO KWABRUSH RESERVE, TURN WITH D1722 TO RESERVE, PROCEED TO KWADUVELA RESERVE PROCEED TO THULASIZWEVCEZA HOSPITAL, PROCEED TO MHONGOZINI SCHOOL PROCEED TO KWADUVELA LOADING PROCEED TO P487, TURN RIGHT TO JOIN R34, AND TURN RIGHT TOWARDS VRYHEID, AND TURN LEFT TO JOIN R33 TURN RIGHT PROCEED TO JOIN N11 PROCEED TO VOLKRUST PROCEED TO R23, PROCEED TO N3, PROCEED TO M2 PROCEED TO JOIN RISSIK STREET PROCEED TO PARK CITY RANK, LOADING AND OFF LOADING ALONG THE ROAD AND TURN BACK TO ULUNDI USING THE SAME ROUTE.



LGKZNG33-2022-NOV

1)	Application Number: APP0143040	2)	Gazette Number: LGKZNG33-2022-NOV
3)	Applicant: MW ZULU ID NO. 7803305667081 Association: MAHLABATHINI-ULUNDI TRANS. ASSOCIATION	4)	Applicant Address: P O BOX 115 ULUNDI 3838
5)	Existing Licence Holder: NOT APPLICABLE ID NO. NOT APPLICABLE	6)	Existing Licence Holder Address: NOT APPLICABLE
7)	Type of application: ADD AUTHORISATIONS/ROUTES	8)	Operating Licence Number: LGKZN0803001521
9)	Vehicle Type: MINIBUS	10)	1 X 13 (SEATED) + 0 (STANDING)
11)	Region: ZULULAND		
12.1	KZPRERC2797030 - ULUNDI TO MABEDLANA (LOCAL) FROM ULUNDI PLAZA TAXI RANK TURN RIGHT TO JOIN PRINCESS MAGOGO GUMEDE STREET WHICH BECOMES UMKHULUTSHANE STREET AND TURN LOADING AND OFFLOADING ALONG THE ROAD, TURN RIGHT ON THE RESEI OFFLOADING ALONG THE ROAD AND TURN BACK TO ULUNDI PLAZA TAXI R	TO JOIN RVOIR TA	P734 ROAD TO NDLOVANE HIGH SCHOOL ROAD.GO STRAIGHT, ANKS TOWARDS MHLAHLANE RESERVE LOADING AND
12.2	KZPRERC2797079 - ULUNDI TO MKHAZANA (LOCAL) FROM ULUNDI PLAZA TAXI RANK TURN RIGHT TO JOIN PRINCESS MAGOGO LOADING ALONG THE ROAD STRAIGHT AND PASS MAQHINGA HIGH SCHOO BACK TOWARDS WHITE UMFOLOZI BRIDGE TOWARDS KWAMJIBHA RESERV ROUTE.	L TURN I	RIGHT TOWARDS GODLUMKHONTO PRIMARY SCHOOL AND TURN
12.3	KZPRERC2797128 - ULUNDI TO UNIT A (LOCAL) FROM ULUNDI PLAZA TAXI RANK TURN RIGHT TO JOIN PRINCESS MAGOGO MNYAMANA ROAD TURN LEFT TO JOIN MFOLOZI STREET AND TURN BACK		
12.4	KZPRERC2797177 - ULUNDI TO UNIT C & D (LOCAL) FROM ULUNDI PLAZA TAXI RANK TURN RIGHT TO JOIN PRINCESS MAGOGO PASS UNIT C LOADING AND OFF LOADING ALONG THE ROAD PASS, PRINCE SECTION D AND TURN LEFT TO JOIN DR. DENNIS MADIDE STREET PROCEE THE ROAD TURN RIGHT TO JON F.T MDLALOSE STREET LOADING AND OFF USING THE SAME ROUTE.	DABULA	AMANZI SCHOOL TURN RIGHT TO JOIN KING SHAKA STREET TO EMTHONJANENI STREET LOADING AND OFF LOADING ALONG
12.5	KZPRERC2797226 - ULUNDI TO MASHONA (LOCAL) FROM ULUNDI PLAZA TAXI RANK TURN RIGHT TO JOIN PRINCESS MAGOGO LOADING ALONG THE ROAD, PASS MAHLABATHINI PRIMARY SCHOOL TURN PROCEED TO ST. FRANCIS HOSPITAL AND TURN BACK TO ULUNDI PLAZA T.	I RIGHT	TO JOIN P702 LOADING AND OFF LOADING ALONG THE ROAD
12.6	KZPRERC2797275 - ULUNDI TO NKONJENI (LOCAL) FROM ULUNDI PLAZA TAXI RANK TURN RIGHT TO JOIN PRINCESS MAGOGO JOIN P244MAYIWANE-MASHONA JUNCTION TURN RIGHT WITH D1721 TO NH PROCEED TO KWAPHINDANGENE RESERVE LOADING AND OFF LOADING AI LOADING ALONG THE ROAD, PROCEED WITH D1717 TO VEZUNYAWO AND RANK USING THE SAME ROUTE.	KONJENI LONG TH	HOSPITAL LOADING AND OFF LOADING ALONG THE ROAD HE ROAD, PROCEED TO KWANGILAZI STORE LOADING AND OFF
12.7	KZPRERC2797324 - ULUNDI TO NHLAZATSHE (LOCAL) FROM ULUNDI PLAZA TAXI RANK TURN RIGHT TO JOIN PRINCESS MAGOGO LEFT WITH P244 PROCEED TO MHLAHLANE RESERVE LOADING AND OFF LO NHLAZATSHE RESERVE LOADING AND OFF LOADING ALONG THE ROAD AN	DADING A	ALONG THE ROAD, PASS THWASANE HIGH SCHOOL PROCEED TO
12.8	KZPRERC2797373 - ULUNDI TO XOLO \ LOMO (LOCAL) FROM ULUNDI PLAZA TAXI RANK TURN RIGHT TO JOIN PRINCESS MAGOGO RIGHT TO JOIN P702 PROCEED AND PASS MASHONA, PASS ST FRANSIS, PA ROAD AND PROCEED TO XOLO LOADING AND OFF LOADING ALONG THE R ALONG THE ROAD AND TURN LEFT TO XASANA RESERVE LOADING AND OF LOMO RESERVE LOADING AND OFF LOADING ALONG THE ROAD, PROCEED PROCEED WITH P702 AND PASS LOMO CLINIC LOADING AND OFF LOADING WITHP702 LOADING AND OFF LOADING ALONG THE ROAD AND TURN BACK	ASS KWA OAD PR F LOADI TO ISIPI ALONG	IVUTHELA RESERVE, LOADING AND OFF LOADING ALONG THE OCEED TO ISPHIVA RESERVELLOMO LOADING AND OFF LOADING NG ALONG THE ROAD.AND TURN BACK TO P702 PROCEED TO HIVA RESERVE LOADING AND OFF LOADING ALONG THE ROAD THE ROAD AND PASS MTHUNZIWOXOLO SCHOOL PROCEED
12.9	KZPRERC2797422 - ULUNDI TO NTANDAKUWELA (LOCAL). FROM ULUNDI PLAZA TAXI RANK TURN RIGHT TO JOIN PRINCESS MAGOGO RIGHT TO JOIN P702 AND PROCEED TO NTANDAKUWELA RESERVE LOADIN RESERVE LOADING AND OFF LOADING ALONG THE ROAD, PROCEED TO SA ALONG THE ROAD AND TURN BACK TO ULUNDI –PLAZA TAXI RANK USING T	IG AND C	OFF LOADING ALONG THE ROAD, PROCEED TO MANEKWANE NE RESERVE LOADING AND OFF LOADING AND OFF LOADING
12.10	KZPRERC2797471 - ULUNDI TO WELA (LOCAL) FROM ULUNDI-PLAZA TAXI RANK TURN RIGHT TO JOIN PRINCESS MAGOOG WITH P702 AND TURN RIGHT TO WELA RESERVE LOADING AND OFF LOADIN WITH SAME ROUTE TO ULUNDI-PLAZA TAXI RANK.		
12.11	KZPRERC2797520 - ULUNDI TO ZONDELA (LOCAL) FROM ULUNDI – PLAZA TAXI RANK TURN LEFT TO JOIN PRINCESS MAGOGO JOIN KING MPANDE STREET, PASS KING MAGEBA PUBLIC SCHOOL AND BAG		
12.12	KZPRERC2797569 - ULUNDI TO THOKOZA (LOCAL) FROM ULUNDI – PLAZA TAXI RANK TURN RIGHT TO JOIN PRINCESS MAGOG KING CETSHWAYO HIGHWAYNP700 TURN RIGHT TOWARDS THENGISANGAY LOADING ALONG THE ROAD PROCEED TO THOKOZA RESERVE AND RETUR	E PRIMA	RY SCHOOL AND PASS THOKOZA STORE LOADING AND OFF
12.13	KZPRERC2797618 - ULUNDI TO EZIHLABENI (LOCAL) FROM ULUNDI-PLAZA TAXI RANK TURN RIGHT TO JOIN PRINCESS MAGOGO JOIN KING CETSHWAYO\P700 PASS ONDINI MUSEUM TURN LEFT TO NDAYII ULUNDI PLAZA TAXI RANK WITH SAME ROUTE.		



LGKZNG33-2022-NOV

REGION: ALL

KZPRERC2797667 - ULUNDI TO NHLUNGWANE (LOCAL)
FROM ULUNDI - PLAZA TAXI RANK TURN RIGHT TO JOIN PRINCESS MAGOGO AND TURN LEFT TO JOIN KING CETSHWAYO HIGHWAY \P700 PASS
NQUNQE PRIMARY SCHOOL, PASS MLABA TRIBAL AUTHORITY SCHOOL, TURN LEFT TO NTILINGWE RESERVE LOADING AND OFF LOADING ALONG
THE ROAD AND TURN BACK TO P700 TURN LEFT TO KWATHUTHU, PROCEED TO NKONJANE LOADING AND OFF LOADING ALONG THE ROAD, AND
TURN BACK TO P700, TURN LEFT TO NTABANKULU RESERVE LOADING AND OFF LOADING ALONG THE ROAD. TURN BACK TO P700 PROCEED TO
DINDI RESERVE WITH P700 LOADING AND OFF LOADING ALONG THE ROAD ,TURN RIGHT WITH D1702 TO NJOMELWANE RESERVE LOADING AND OFF
LOADING ALONG THE ROAD AND TURN BACK TO P700 PROCEED AND PASS NHLUNGWANE HIGH SCHOOL TURN LEFT TO ZILULWANE RESERVE
LOADING ALONG THE ROAD AND BACK TO P700 PROCEED AND TURN RIGHT WITH D1733 TO NOULWANE RESERVE LOADING AND OFF
LOADING ALONG THE ROAD AND BACK TO P700 PROCEED AND TURN LEFT WITH HLUSHWANA PRIMARY SCHOOL TO BHEKIMBAZO RESERVE AND
BACK TO ULUNDI-PLAZA TAXI RANK USING THE SAME ROUTE. 12.14

12.15 KZPRERC2797716 - ULUNDI TO OKHUKHO (LOCAL)

BACK TO ULUNDI-PLAZA TAXI RANK USING THE SAME ROUTE

FROM ULUNDI PLAZA TAXI RANK TURN RIGHT TO JOIN PRINCESS MAGOGO STREET, AND TURN LEFT TO JOIN KING DINIZULU HIGHWAY AND TURN LEFT TO KING CETSHWAYO\P700 PASS MGABABA RESERVE LOADING AND OFF LOADING ALONG THE ROAD PROCEED TO OKHUKHO MINE AND TURN BACK TO ULUNDI PLAZA TAXI RANK USING THE SAME ROUTE.

12.16

KZPRERC2797765 - ULUNDI TO DUMANENI (LOCAL) FROM ULUNDI PLAZA TAXI RANK TURN RIGHT TO JOIN PRINCESS MAGOGO STREET AND TURN LEFT TO KING CETSHWAYO\P700 AND TURN RIGHT TO DUMANENI RESERVE LOADING AND OFF LOADING ALONG THE ROAD PASS TSHENILOLWAZI SCHOOL PROCEED TO DUMANENI AND PASS KWAMAYISE STORE AND PROCEED TO EKUJULENI SCHOOL AND TURN BACK TO ULUNDI-PLAZA TAXI RANK USING THE SAME ROUTE

KZPRERC2797814 - ULUNDI TO HLOPHEKHULU (LOCAL) 12.17

FROM ULUNDI-PLAZA TAXI RANK TURN RIGHT TO PRINCESS MAGOGO STREET AND TURN LEFT TO KING DINIZULU HIGHWAY AND TURN LEFT TO KING CETSHWAYO AND TURN LEFT WITH D1700 PROCEED TO HLOPHEKHULU TURN RIGHT TO D1715 PASS KWAGIJIMA STORE AND TURN BACK AND TURN BACK AND TURN BACK AT HLOPHEKHULU RESERVE AND TURN BACK TO ULUNDI-PLAZA TAXI RANK USING THE SAME ROUTE.

12.18

KZPRERC2797863 - ULUNDI TO KWACEZA (LOCAL)
FROM ULUNDI PLAZA TAXI RANK ASSOCIATION TURN RIGHT TO JOIN PRINCESS MAGOGO STREET AND TURN RIGHT TO JOIN KING DINUZULU
HIGHWAY PROCEED TO JOIN P522,PROCEED TO MADAKA RESERVE LOADING AND OFF LOADING ALONG THE ROAD, PROCEED TO NDINDE RESERVE
LOADING AND OFF LOADING ALONG THE ROAD, PROCEED TO MAME RESERVE, LOADING AND OFF LOADING ALONG THE ROAD PROCEED WITH
P52/R66 AND TURN LEFT WITH P487 TO KWACEZA PROCEED TO PHANGODE RESERVE LOADING AND OFF LOADIND ALONG THE ROAD, PROCEED
TO EZIMFABENI RESERVE LOADING AND OFF LOADING ALONG THE ROAD, PROCEED ROAD, PROCEED TO DAMBA RESERVE LOADING AND OFF LOADING ALONG THE ROAD, PROCEED TO MILONGA RESERVE LOADING AND OFF LOADING AND HOSPITAL AND TURN BACK TO CEZA HOSPITAL, PROCEED TO MPHONGOZINI SCHOOL LOADING AND OFF LOADING ALONG THE ROAD AND BACK TO ULUNDI PLAZA TAXI RANK USING THE SAME ROUTE.

12.19

KZPRERC2797912 - ULUNDI TO ISITETEMUN IDLEBE (LOCAL)
FROM ULUNDI-TAXI RANK AND TURN RIGHT TO JOIN PRINCESS MAGOGO STREET AND TURN RIGHT TO JOIN KING DINIZULU HIGHWAY AND TURN
LEFT TO JOIN P244 AND PROCEED PASS NKONJENI AREA, AND PROCEED TO MHLAHLANE RESERVE AND TURN RIGHT TO JOIN P704 PROCEED TO
KWAMAHLEZA RESERVE AND TURN RIGHT TO JOIN 2292, PROCEED TO GOQO RESERVE, PROCEED TO KWANGENETSHENI RESERVE AND TURN BACK
TO JOIN P704, PROCEED AND PASS IDLEBE STORE AND TURN RIGHT TO D1718, PASS IDLEBE SCHOOL AND TURN RIGHT WITH 2293 PROCEED TO
OGODWENI RESERVE PROCEED TO D1718 AND TURN RIGHT WITH P704 PASS MWELASE PRIMARY SCHOOL PROCEED TO MLOVU RESERVE AND
TURN BACK WITH P704 AND TURN RIGHT WITH D1719 TO ISITETEMU RESERVE LOADING AND OFF LOADING ALONG THE ROAD AND TURN BACK TO
ULUNDI -PLAZA TAXI RANK USING THE SAME ROUTE.

12.20 KZPRERC2797961 - ULUNDI TO OSUTHU (LOCAL)

TO FROM ULUNDI PLAZA TAXI RANK TURN RIGHT TO JOIN PRINCESS MAGOGO STREET AND TURN RIGHT TO JOIN KING DINIZULU HIGHWAY PROCEED TO P522 PASS NDINDE RESERVE PROCEED PASS KWAMAME TURN LEFT WITH D1820 TO OSUTU RESERVE LOADING AND OFF LOADING ALONG THE ROAD PROCEED PASS SONKESHANA PRIMARY SCHOOL LOADING AND OFF LOADING ALONG THE ROAD ,PROCEED AND PASS OSUTHU SCHOOL LOADING AND OFF LOADING ALONG THE ROAD PROCEED AND PASS QUEEN KAMSWELI SCHOOL LOADING AND OFF LOADING ALONG THE ROAD AND PROCEED TO OSUTHU TAXI RANK LOADING AND OFF LOADING ALONG THE ROAD AND TURN BACK TO ULUNDI PLAZA TAXI RANK USING THE SAME ROUTE

12.21

KZPRERC2798010 - ULUNDI TO ESIGODIPHOLA (LOCAL)
FROM ULUNDI PLAZA TAXI RANK AND TURN RIGHT TO JOIN PRINCESS MAGOGO STREET AND TURN LEFT TO JOIN KING DINIZULU HIGHWAY AND
TURN RIGHT TO JOIN R34 LOADING AND OFF LOADING ALONG THE ROAD PROCEED AND PASS MAKHOSINI RESERVE AND TURN RIGHT TO
LANDULWAZI PRIMARY SCHOOL AND PROCEED TO ESIGODIPHOLA RESERVE LOADING AND OFF LOADING ALONG THE ROAD, PROCEED AND PASS
LANDULWAZI PRIMARY SCHOOL LOADING AND OFF LOADING ALONG THE ROAD AND TURN BACK TO ULUNDI PLAZA TAXI RANK USING THE SAME ROUTE DETAILED

KZPRERC2798059 - ULUNDI TO DENNY DALTON (LOCAL) FROM ULUNDI PLAZA TAXI RANK AND TURN RIGHT TO JOIN PRINCESS MAGOGO STREET AND TURN LEFT TO JOIN KING DINIZULU HIGHWAY PROCEED TO ULUNDI 19 WITH P52 AND TURN HIGHT TO JOIN PHINCESS MAGGIGS STREET AND TURN LEFT TO JOIN KING DINIZULU HIGHWAY
PROCEED TO ULUNDI 19 WITH P52 AND TURN RIGHT TO JOIN R34, PROCEED TO EMAKHOSINI RESERVE LOADING AND OFF LOADING ALLONG THE
PROCEED AND CROSS MAPHOMA BRIDGE PASS MPOFAZANA CRÈCHE PROCEED TO P47 AND TURN RIGHT TO DENNY DALTON PASS MDUMEZWENI
STORE LOADING AND OFF LOADING ALONG THE ROAD PROCEED AND TURN RIGHT WITH PASS BUHLEBELANGA SCHOOL LOADING AND OFF
LOADING ALONG THE ROAD AND TURN LEFT PASS MPUNGAMHLOPHE POLICE STATION LOADING AND OFF LOADING ALONG THE ROAD PASS
PENTECOSTAL CHURCH LOADING AND OFF LOADING ALONG THE ROAD PROCEED WITH D 3142 LOADING AND OFF LOADING ALONG THE ROAD AND TURN LEFT WITH D 3144 PROCEED TO EZIBOMVU RESERVE AND TURN BACK TO ULUNDI-PLAZA TAXI RANK USING THE SAME ROUTE

12.23

KZPRERC2798108 - ULUNDI TO BABANANGO (LOCAL DISTANCE)
FROM ULUNDI – PLAZA TAXI RANK AND TURN RIGHT TO JOIN PRINCESS MAGOGO STREET AND TURN LEFT TO JOIN KING DINIZULU HIGHWAY, AND
PROCEED TO ULUNDI 19 WITH R 66 TO JOIN R34 PASS EMAKHOSINI RESERVE AND TURN LEFT TO BABANANGO RESERVE WITH P432 LOADING AND
OFF LOADING ALONG THE ROAD PROCEED WITH P432 TO BABANAGO PASS KONINGSDAL FARM PROCEED AND CROSS MPEMBENI BRIDGE
PROCEED TO P250,LOADING AND OFF LOADING ALONG THE ROAD TURN RIGHT TO JOIN P48 PROCEED TO BABANANGO LOADING AND OFF LOADING ALONG THE ROAD, PASS BABANANGO VILLAGE PROCEED TO BABANANGO TAXI RANK AND TURN BACK TO ULUNDI -PLAZA TAXI RANK USING THE

KZPRERC2798157 - ULUNDI VIA KWACEZA TO VRYHEID (LONG DISTANCE) 12.24

FROM ULUNDI-PLAZA TAXI RANK TURN RIGHT TO JOIN PRINCESS MAGOGO STREET AND TURN RIGHT TO JOIN KING DINIZULU HIGHWAY PROCEED TO JOIN P522, PROCEED TO MADAKA RESERVE LOADING AND OFF LOADING ALONG THE ROAD, PROCEED TO NDINDE RESERVE LOADING AND OFF LOADING ALONG THE ROAD, PROCEED TO MAME RESERVE, LOADING AND OFF LOADING ALONG THE ROAD PROCEED WITH P522\ R66 AND TURN LOADING ALONG THE HOAD, PROCEED TO MAME RESERVE, LOADING AND OFF LOADING ALONG THE HOAD PROCEED WITH PS221 466 AND TURN LEFT TO KWA-CEZA PROCEED TO PHANGODE RESERVE, LOADING AND OFF LOADING ALONG THE ROAD, PROCEED TO EZIMFABENI RESERVE, LOADING AND OFF LOADING ALONG THE ROAD, PROCEED TO DAMBA RESERVE LOADING ALONG THE ROAD, PROCEED TO DAMBA RESERVE LOADING AND OFF LOADING ALONG THE ROAD, PROCEED TO NHLONGA RESERVE LOADING AND OFF LOADING ALONG THE ROAD, PROCEED TO KWA-BRUSH RESERVE LOADING AND OFF LOADING AND TURN BACK TO KWADUVELA USING THE SAME ROUTE.

12.25



12.26	KZPRERC2798304 - ULUNDI TO DUNDEE (LONG DISTANCE) FROM ULUNDI TAXI RANK TURN RIGHT TO JOIN PRINCESS MAGOGO AND TURN LEFT TO JOIN KING DINIZULU HIGHWAY JOIN R66, PROCEED TO ULUNDI19 AND TURN RIGHT TO JOIN R34 PROCEED AND TURN LEFT TO JOIN R33, TURN LEFT AND PROCEED WITH R33 TO DUNDEE AND TURN RIGHT TAXI RANK. OFFLOAD AND LOAD PASSENGERS BACK TO ULUNDI USING THE SAME ROUTE.
12.27	KZPRERC2798353 - ULUNDI TO NEWCASTLE (LONG DISTANCE) FROM ULUNDI PLAZA TAXI RANK TURN RIGHT TO JOIN PRINCESS MAGOGO TURN LEFT TO JOIN KING DINUZULU HIGHWAY JOIN R66 TURN RIGHT TO JOIN R34 PROCEED AND TURN LEFT TO JOIN R 33 AND TURN LEFT PROCEED AND TURN RIGHT AT BLOOD RIVER INTERSECTION, PROCEED TURN LEFT TO JOIN P483 TURN LEFT TO JOIN N11 TURN RIGHT TO JOIN ALLEN STREET JOIN MURCHISON STREET AND TURN TO NEWCASTLE TAXI RANK USING VOORTREKKER STREET DROP PASSENGERS, PICK UP PASSENGERS AND RETURN TO ULUNDI USING THE SAME ROUTE.
12.28	KZPRERC2798402 - ULUNDI TO LADYSMITH (LONG DISTANCE) FROM ULUNDI TAXI RANK TURN RIGHT TO JOIN PRINCESS MAGOGO STREET, TURN LEFT TO JOIN KING DINUZULU HIGHWAY, PROCEED TO ULUNDI 19 TURN RIGHT TO JOIN R34, PROCEED TO R39, PROCEED TO DUNDEE PROCEED TO R602, PROCEED TO N11 BECOMING NEWCASTLE ROAD, PROCEED TO LADYSMITH TAXI RANK ON QUEEN STREET OFF LOADING AND LOADING AND BACK TO ULUNDI USING THE SAME ROUTE.
12.29	KZPRERC2798206 - ULUNDI VIA KWADUVELA TO JOHANNESBURG (LONG DISTANCE) FROM ULUNDI TAXI RANK TURN RIGHT TO JOIN PRINCESS MAGOGO STREET AND TURN RIGHT TO JOIN KING DINIZULU HIGHWAY AND TURN LEFT TO JOIN PS22 PROCEED TO MADAKA RESERVE, PROCEED TO MAME RESERVE, PROCEED WITH P522NR66 AND TURN LEFT TO P487 TO KWACEZA PROCEED TO PHANGODE RESERVE, PROCEED TO EZIMFABENI RESERVE, PROCEED TO DLABANE RESERVE PROCEED, TO DAMBA RESERVE PROCEED TO NHLONGA RESERVE, PROCEED TO MADUVELA RESERVE PROCEED TO HULASIZWEVECZA HOSPITAL, PROCEED TO MHONGOZINI SCHOOL PROCEED TO TO KWADUVELA LOADING PROCEED TO P487, TURN RIGHT TO JOIN R34, AND TURN RIGHT TOWARDS VRYHEID, AND TURN LEFT TO JOIN R33 TURN RIGHT PROCEED TO JOIN N11 PROCEED TO VOLKRUST PROCEED TO DR3, PROCEED TO M3, PROCEED TO M29 PROCEED TO JOIN R15SIK STREET PROCEED TO PARK CITY RANK, LOADING AND OFF LOADING ALONG THE ROAD AND TURN BACK TO ULUNDI USING ETHE SAME ROUTE.

2)



GAZETTE

LGKZNG33-2022-NOV

REGION: ALL

Gazette Number: LGKZNG33-2022-NOV

1)	Application Number: AFF0145000	2)	Gazette Number: LGRZNG55-2022-NOV
3)	Applicant: SB MBATHA ID NO. 7408155365081 Association: MAHLABATHINI-ULUNDI TRANS. ASSOCIATION	4)	Applicant Address: P O BOX 586 ULUNDI 3838
5)	Existing Licence Holder: NOT APPLICABLE ID NO. NOT APPLICABLE	6)	Existing Licence Holder Address: NOT APPLICABLE
7)	Type of application: ADD AUTHORISATIONS/ROUTES	8)	Operating Licence Number: LGKZN0803000848
9)	Vehicle Type: MINIBUS	10)	1 X 15 (SEATED) + 0 (STANDING)
11)	Region: ZULULAND		
12.1	KZPRERC2797030 - ULUNDI TO MABEDLANA (LOCAL) FROM ULUNDI PLAZA TAXI RANK TURN RIGHT TO JOIN PRINCESS MAGOGO GUMEDE STREET WHICH BECOMES UMKHULUTSHANE STREET AND TURN ' LOADING AND OFFLOADING ALONG THE ROAD, TURN RIGHT ON THE RESEI OFFLOADING ALONG THE ROAD AND TURN BACK TO ULUNDI PLAZA TAXI R.	TO JOIN RVOIR T	P734 ROAD TO NDLOVANE HIGH SCHOOL ROAD.GO STRAIGHT, ANKS TOWARDS MHLAHLANE RESERVE LOADING AND
12.2	KZPRERC2797079 - ULUNDI TO MKHAZANA (LOCAL) FROM ULUNDI PLAZA TAXI RANK TURN RIGHT TO JOIN PRINCESS MAGOGO CROSS KING DINIZULU STRAIGHT TO MKHAZANE LOADING AND OFF- LOADING ALONG THE ROAD STRAIGHT AND PASS MAQHINGA HIGH SCHOOL TURN RIGHT TOWARDS GODLUMKHONTO PRIMARY SCHOOL AND TURN BACK TOWARDS WHITE UMFOLOZI BRIDGE TOWARDS KWAMJIBHA RESERVE AND TURN BACK TO ULUNDI PLAZA TAXI RANK USING THE SAME ROUTE.		
12.3	KZPRERC2797128 - ULUNDI TO UNIT A (LOCAL) FROM ULUNDI PLAZA TAXI RANK TURN RIGHT TO JOIN PRINCESS MAGOGO MNYAMANA ROAD TURN LEFT TO JOIN MFOLOZI STREET AND TURN BACK T		
12.4	KZPRERC2797177 - ULUNDI TO UNIT C & D (LOCAL) FROM ULUNDI PLAZA TAXI RANK TURN RIGHT TO JOIN PRINCESS MAGOGO PASS UNIT C LOADING AND OFF LOADING ALONG THE ROAD PASS, PRINCE SECTION D AND TURN LEFT TO JOIN DR. DENNIS MADIDE STREET PROCEEI THE ROAD TURN RIGHT TO JON F.T MDLALOSE STREET LOADING AND OFF USING THE SAME ROUTE.	DABULA	AMANZI SCHOOL TURN RIGHT TO JOIN KING SHAKA STREET TO EMTHONJANENI STREET LOADING AND OFF LOADING ALONG
12.5	KZPRERC2797226 - ULUNDI TO MASHONA (LOCAL) FROM ULUNDI PLAZA TAXI RANK TURN RIGHT TO JOIN PRINCESS MAGOGO LOADING ALONG THE ROAD, PASS MAHLABATHINI PRIMARY SCHOOL TURN PROCEED TO ST. FRANCIS HOSPITAL AND TURN BACK TO ULUNDI PLAZA T.	RIGHT	TO JOIN P702 LOADING AND OFF LOADING ALONG THE ROAD
12.6	KZPRERC2797275 - ULUNDI TO NKONJENI (LOCAL) FROM ULUNDI PLAZA TAXI RANK TURN RIGHT TO JOIN PRINCESS MAGOGO JOIN P244MAYIWANE-MASHONA JUNCTION TURN RIGHT WITH D1721 TO NK PROCEED TO KWAPHINDANGENE RESERVE LOADING AND OFF LOADING AI LOADING ALONG THE ROAD, PROCEED WITH D1717 TO VEZUNYAWO AND RANK USING THE SAME ROUTE.	KONJENI LONG TH	HOSPITAL LOADING AND OFF LOADING ALONG THE ROAD HE ROAD, PROCEED TO KWANGILAZI STORE LOADING AND OFF
12.7	KZPRERC2797324 - ULUNDI TO NHLAZATSHE (LOCAL) FROM ULUNDI PLAZA TAXI RANK TURN RIGHT TO JOIN PRINCESS MAGOGO LEFT WITH P244 PROCEED TO MHLAHLANE RESERVE LOADING AND OFF LO NHLAZATSHE RESERVE LOADING AND OFF LOADING ALONG THE ROAD AN	DADING.	ALONG THE ROAD, PASS THWASANE HIGH SCHOOL PROCEED TO
12.8	KZPRERC2797373 - ULUNDI TO XOLO \ LOMO (LOCAL) FROM ULUNDI PLAZA TAXI RANK TURN RIGHT TO JOIN PRINCESS MAGOGO RIGHT TO JOIN P702 PROCEED AND PASS MASHONA, PASS ST FRANSIS, PA ROAD AND PROCEED TO XOLO LOADING AND OFF LOADING ALONG THE RI ALONG THE ROAD AND TURN LEFT TO XASANA RESERVE LOADING AND OF LOMO RESERVE LOADING AND OFF LOADING ALONG THE ROAD, PROCEED PROCEED WITH P702 AND PASS LOMO CLINIC LOADING AND OFF LOADING WITHP702 LOADING AND OFF LOADING ALONG THE ROAD AND TURN BACK	ASS KWA OAD PR F LOAD! TO ISIP ALONG	NUTHELA RESERVE, LOADING AND OFF LOADING ALONG THE OCEED TO ISPHIVA RESERVELOMO LOADING AND OFF LOADING NG ALONG THE ROAD AND TURN BACK TO P702 PROCEED TO HIVA RESERVE LOADING AND OFF LOADING ALONG THE ROAD THE ROAD AND PASS MTHUNZIWOXOLO SCHOOL PROCEED
12.9	KZPRERC2797422 - ULUNDI TO NTANDAKUWELA (LOCAL). FROM ULUNDI PLAZA TAXI RANK TURN RIGHT TO JOIN PRINCESS MAGOGO RIGHT TO JOIN P702 AND PROCEED TO NTANDAKUWELA RESERVE LOADIN RESERVE LOADING AND OFF LOADING ALONG THE ROAD, PROCEED TO SA ALONG THE ROAD AND TURN BACK TO ULUNDI –PLAZA TAXI RANK USING T	IG AND C	OFF LOADING ALONG THE ROAD, PROCEED TO MANEKWANE NE RESERVE LOADING AND OFF LOADING AND OFF LOADING
12.10	KZPRERC2797471 - ULUNDI TO WELA (LOCAL) FROM ULUNDI-PLAZA TAXI RANK TURN RIGHT TO JOIN PRINCESS MAGOOG WITH P702 AND TURN RIGHT TO WELA RESERVE LOADING AND OFF LOADIN WITH SAME ROUTE TO ULUNDI-PLAZA TAXI RANK.		
12.11	KZPRERC2797520 - ULUNDI TO ZONDELA (LOCAL) FROM ULUNDI – PLAZA TAXI RANK TURN LEFT TO JOIN PRINCESS MAGOGO JOIN KING MPANDE STREET, PASS KING MAGEBA PUBLIC SCHOOL AND BAG		
12.12	KZPRERC2797569 - ULUNDI TO THOKOZA (LOCAL) FROM ULUNDI – PLAZA TAXI RANK TURN RIGHT TO JOIN PRINCESS MAGOG KING CETSHWAYO HIGHWAYP700 TURN RIGHT TOWARDS THENGISANGAY LOADING ALONG THE ROAD PROCEED TO THOKOZA RESERVE AND RETUR	E PRIMA	RY SCHOOL AND PASS THOKOZA STORE LOADING AND OFF
12.13	KZPRERC2797618 - ULUNDI TO EZIHLABENI (LOCAL) FROM ULUNDI-PLAZA TAXI RANK TURN RIGHT TO JOIN PRINCESS MAGOGO JOIN KING CETSHWAYOV-700 PASS ONDINI MUSEUM TURN LEFT TO NDAYIN ULUNDI PLAZA TAXI RANK WITH SAME ROUTE.		



LGKZNG33-2022-NOV

REGION: ALL

KZPRERC2797667 - ULUNDI TO NHLUNGWANE (LOCAL)
FROM ULUNDI - PLAZA TAXI RANK TURN RIGHT TO JOIN PRINCESS MAGOGO AND TURN LEFT TO JOIN KING CETSHWAYO HIGHWAY \P700 PASS
NQUNQE PRIMARY SCHOOL, PASS MLABA TRIBAL AUTHORITY SCHOOL, TURN LEFT TO NTILINGWE RESERVE LOADING AND OFF LOADING ALONG
THE ROAD AND TURN BACK TO P700 TURN LEFT TO KWATHUTHU, PROCEED TO NKONJANE LOADING AND OFF LOADING ALONG THE ROAD, AND
TURN BACK TO P700, TURN LEFT TO NTABANKULU RESERVE LOADING AND OFF LOADING ALONG THE ROAD. TURN BACK TO P700 PROCEED TO
DINDI RESERVE WITH P700 LOADING AND OFF LOADING ALONG THE ROAD, TURN RIGHT WITH D1702 TO NJOMELWANE RESERVE LOADING AND OFF
LOADING ALONG THE ROAD AND TURN BACK TO P700 PROCEED AND PASS NHLUNGWANE HIGH SCHOOL TURN LEFT TO ZILULWANE RESERVE
LOADING ALONG THE ROAD AND BACK TO P700 PROCEED AND TURN RIGHT WITH D1733 TO NOULWANE RESERVE LOADING AND OFF
LOADING ALONG THE ROAD AND BACK TO P700 PROCEED AND TURN LEFT WITH HLUSHWANA PRIMARY SCHOOL TO BHEKIMBAZO RESERVE AND
BACK TO ULUNDI-PLAZA TAXI RANK USING THE SAME ROUTE. 12.14

BACK TO ULUNDI-PLAZA TAXI RANK USING THE SAME ROUTE

12.15 KZPRERC2797716 - ULUNDI TO OKHUKHO (LOCAL)

FROM ULUNDI PLAZA TAXI RANK TURN RIGHT TO JOIN PRINCESS MAGOGO STREET, AND TURN LEFT TO JOIN KING DINIZULU HIGHWAY AND TURN LEFT TO KING CETSHWAYO\P700 PASS MGABABA RESERVE LOADING AND OFF LOADING ALONG THE ROAD PROCEED TO OKHUKHO MINE AND TURN BACK TO ULUNDI PLAZA TAXI RANK USING THE SAME ROUTE.

12.16

KZPRERC2797765 - ULUNDI TO DUMANENI (LOCAL) FROM ULUNDI PLAZA TAXI RANK TURN RIGHT TO JOIN PRINCESS MAGOGO STREET AND TURN LEFT TO KING CETSHWAYO\P700 AND TURN RIGHT TO DUMANENI RESERVE LOADING AND OFF LOADING ALONG THE ROAD PASS TSHENILOLWAZI SCHOOL PROCEED TO DUMANENI AND PASS KWAMAYISE STORE AND PROCEED TO EKUJULENI SCHOOL AND TURN BACK TO ULUNDI-PLAZA TAXI RANK USING THE SAME ROUTE

12.17 KZPRERC2797814 - ULUNDI TO HLOPHEKHULU (LOCAL)

FROM ULUNDI-PLAZA TAXI RANK TURN RIGHT TO PRINCESS MAGOGO STREET AND TURN LEFT TO KING DINIZULU HIGHWAY AND TURN LEFT TO KING CETSHWAYO AND TURN LEFT WITH D1700 PROCEED TO HLOPHEKHULU TURN RIGHT TO D1715 PASS KWAGIJIMA STORE AND TURN BACK AND TURN BACK AND TURN BACK AT HLOPHEKHULU RESERVE AND TURN BACK TO ULUNDI-PLAZA TAXI RANK USING THE SAME ROUTE.

12.18

KZPRERC2797863 - ULUNDI TO KWACEZA (LOCAL)
FROM ULUNDI PLAZA TAXI RANK ASSOCIATION TURN RIGHT TO JOIN PRINCESS MAGOGO STREET AND TURN RIGHT TO JOIN KING DINUZULU
HIGHWAY PROCEED TO JOIN P522,PROCEED TO MADAKA RESERVE LOADING AND OFF LOADING ALONG THE ROAD, PROCEED TO NDINDE RESERVE
LOADING AND OFF LOADING ALONG THE ROAD, PROCEED TO MAME RESERVE, LOADING AND OFF LOADING ALONG THE ROAD PROCEED WITH
P52/R66 AND TURN LEFT WITH P487 TO KWACEZA PROCEED TO PHANGODE RESERVE LOADING AND OFF LOADIND ALONG THE ROAD, PROCEED
TO EZIMFABENI RESERVE LOADING AND OFF LOADING ALONG THE ROAD, PROCEED ROAD, PROCEED TO DAMBA RESERVE LOADING AND OFF LOADING ALONG THE ROAD, PROCEED TO MILONGA RESERVE LOADING AND OFF LOADING AND HOSPITAL AND TURN BACK TO CEZA HOSPITAL, PROCEED TO MPHONGOZINI SCHOOL LOADING AND OFF LOADING ALONG THE ROAD AND BACK TO ULUNDI PLAZA TAXI RANK USING THE SAME ROUTE.

12.19

KZPRERC2797912 - ULUNDI TO ISITETEMUN IDLEBE (LOCAL)
FROM ULUNDI-TAXI RANK AND TURN RIGHT TO JOIN PRINCESS MAGOGO STREET AND TURN RIGHT TO JOIN KING DINIZULU HIGHWAY AND TURN
LEFT TO JOIN P244 AND PROCEED PASS NKONJENI AREA, AND PROCEED TO MHLAHLANE RESERVE AND TURN RIGHT TO JOIN P704 PROCEED TO
KWAMAHLEZA RESERVE AND TURN RIGHT TO JOIN 2292, PROCEED TO GOQO RESERVE, PROCEED TO KWANGENETSHENI RESERVE AND TURN BACK
TO JOIN P704, PROCEED AND PASS IDLEBE STORE AND TURN RIGHT TO D1718, PASS IDLEBE SCHOOL AND TURN RIGHT WITH 2293 PROCEED TO
OGODWENI RESERVE PROCEED TO D1718 AND TURN RIGHT WITH P704 PASS MWELASE PRIMARY SCHOOL PROCEED TO MLOVU RESERVE AND
TURN BACK WITH P704 AND TURN RIGHT WITH D1719 TO ISITETEMU RESERVE LOADING AND OFF LOADING ALONG THE ROAD AND TURN BACK TO
ULUNDI -PLAZA TAXI RANK USING THE SAME ROUTE.

12.20 KZPRERC2797961 - ULUNDI TO OSUTHU (LOCAL)

TO FROM ULUNDI PLAZA TAXI RANK TURN RIGHT TO JOIN PRINCESS MAGOGO STREET AND TURN RIGHT TO JOIN KING DINIZULU HIGHWAY PROCEED TO P522 PASS NDINDE RESERVE PROCEED PASS KWAMAME TURN LEFT WITH D1820 TO OSUTU RESERVE LOADING AND OFF LOADING ALONG THE ROAD PROCEED PASS SONKESHANA PRIMARY SCHOOL LOADING AND OFF LOADING ALONG THE ROAD ,PROCEED AND PASS OSUTHU SCHOOL LOADING AND OFF LOADING ALONG THE ROAD PROCEED AND PASS QUEEN KAMSWELI SCHOOL LOADING AND OFF LOADING ALONG THE ROAD AND PROCEED TO OSUTHU TAXI RANK LOADING AND OFF LOADING ALONG THE ROAD AND TURN BACK TO ULUNDI PLAZA TAXI RANK USING THE SAME ROUTE

12.21

KZPRERC2798010 - ULUNDI TO ESIGODIPHOLA (LOCAL)
FROM ULUNDI PLAZA TAXI RANK AND TURN RIGHT TO JOIN PRINCESS MAGOGO STREET AND TURN LEFT TO JOIN KING DINIZULU HIGHWAY AND
TURN RIGHT TO JOIN R34 LOADING AND OFF LOADING ALONG THE ROAD PROCEED AND PASS MAKHOSINI RESERVE AND TURN RIGHT TO
LANDULWAZI PRIMARY SCHOOL AND PROCEED TO ESIGODIPHOLA RESERVE LOADING AND OFF LOADING ALONG THE ROAD, PROCEED AND PASS
LANDULWAZI PRIMARY SCHOOL LOADING AND OFF LOADING ALONG THE ROAD AND TURN BACK TO ULUNDI PLAZA TAXI RANK USING THE SAME ROUTE DETAILED

KZPRERC2798059 - ULUNDI TO DENNY DALTON (LOCAL) FROM ULUNDI PLAZA TAXI RANK AND TURN RIGHT TO JOIN PRINCESS MAGOGO STREET AND TURN LEFT TO JOIN KING DINIZULU HIGHWAY PROCEED TO ULUNDI 19 WITH P52 AND TURN HIGHT TO JOIN PHINCESS MAGGIGS STREET AND TURN LEFT TO JOIN KING DINIZULU HIGHWAY
PROCEED TO ULUNDI 19 WITH P52 AND TURN RIGHT TO JOIN R34, PROCEED TO EMAKHOSINI RESERVE LOADING AND OFF LOADING ALLONG THE
PROCEED AND CROSS MAPHOMA BRIDGE PASS MPOFAZANA CRÈCHE PROCEED TO P47 AND TURN RIGHT TO DENNY DALTON PASS MDUMEZWENI
STORE LOADING AND OFF LOADING ALONG THE ROAD PROCEED AND TURN RIGHT WITH PASS BUHLEBELANGA SCHOOL LOADING AND OFF
LOADING ALONG THE ROAD AND TURN LEFT PASS MPUNGAMHLOPHE POLICE STATION LOADING AND OFF LOADING ALONG THE ROAD PASS
PENTECOSTAL CHURCH LOADING AND OFF LOADING ALONG THE ROAD PROCEED WITH D 3142 LOADING AND OFF LOADING ALONG THE ROAD AND TURN LEFT WITH D 3144 PROCEED TO EZIBOMVU RESERVE AND TURN BACK TO ULUNDI-PLAZA TAXI RANK USING THE SAME ROUTE

12.23

KZPRERC2798108 - ULUNDI TO BABANANGO (LOCAL DISTANCE)
FROM ULUNDI – PLAZA TAXI RANK AND TURN RIGHT TO JOIN PRINCESS MAGOGO STREET AND TURN LEFT TO JOIN KING DINIZULU HIGHWAY, AND
PROCEED TO ULUNDI 19 WITH R 66 TO JOIN R34 PASS EMAKHOSINI RESERVE AND TURN LEFT TO BABANANGO RESERVE WITH P432 LOADING AND
OFF LOADING ALONG THE ROAD PROCEED WITH P432 TO BABANAGO PASS KONINGSDAL FARM PROCEED AND CROSS MPEMBENI BRIDGE
PROCEED TO P250,LOADING AND OFF LOADING ALONG THE ROAD TURN RIGHT TO JOIN P48 PROCEED TO BABANANGO LOADING AND OFF LOADING ALONG THE ROAD, PASS BABANANGO VILLAGE PROCEED TO BABANANGO TAXI RANK AND TURN BACK TO ULUNDI -PLAZA TAXI RANK USING THE

KZPRERC2798157 - ULUNDI VIA KWACEZA TO VRYHEID (LONG DISTANCE) 12.24

FROM ULUNDI-PLAZA TAXI RANK TURN RIGHT TO JOIN PRINCESS MAGOGO STREET AND TURN RIGHT TO JOIN KING DINIZULU HIGHWAY PROCEED TO JOIN P522, PROCEED TO MADAKA RESERVE LOADING AND OFF LOADING ALONG THE ROAD, PROCEED TO NDINDE RESERVE LOADING AND OFF LOADING ALONG THE ROAD, PROCEED TO MAME RESERVE, LOADING AND OFF LOADING ALONG THE ROAD PROCEED WITH P522\ R66 AND TURN LOADING ALONG THE HOAD, PROCEED TO MAME RESERVE, LOADING AND OFF LOADING ALONG THE HOAD PROCEED WITH PS221 466 AND TURN LEFT TO KWA-CEZA PROCEED TO PHANGODE RESERVE, LOADING AND OFF LOADING ALONG THE ROAD, PROCEED TO EZIMFABENI RESERVE, LOADING AND OFF LOADING ALONG THE ROAD, PROCEED TO DAMBA RESERVE LOADING ALONG THE ROAD, PROCEED TO DAMBA RESERVE LOADING AND OFF LOADING ALONG THE ROAD, PROCEED TO NHLONGA RESERVE LOADING AND OFF LOADING ALONG THE ROAD, PROCEED TO KWA-BRUSH RESERVE LOADING AND OFF LOADING AND TURN BACK TO KWADUVELA USING THE SAME ROUTE.

12.25

KZPRERC2798255 - ULUNDI TO DUMANENI (LOCAL) FROM ULUNDI PLAZA TAX RANK TURN RIGHT TO JOIN PRINCESS MAGOGO STREET AND TURN LEFT TO JOIN KING DINUZULU AND TURN LEFT TO JOIN KING CETSHWAYO P700 PASS ONDINI MUSEUM PROCEED TO DUMANENI RESERVE LOADING AND OFFLOADING AND BACK THROUGH THE SAME



LGKZNG33-2022-NOV

12.26	KZPRERC2798304 - ULUNDI TO DUNDEE (LONG DISTANCE) FROM ULUNDI TAXI RANK TURN RIGHT TO JOIN PRINCESS MAGOGO AND TURN LEFT TO JOIN KING DINIZULU HIGHWAY JOIN R66, PROCEED TO ULUNDI19 AND TURN RIGHT TO JOIN R34 PROCEED AND TURN LEFT TO JOIN R33, TURN LEFT AND PROCEED WITH R33 TO DUNDEE AND TURN RIGHT TAXI RANK. OFFLOAD AND LOAD PASSENGERS BACK TO ULUNDI USING THE SAME ROUTE.
12.27	KZPRERC2798353 - ULUNDI TO NEWCASTLE (LONG DISTANCE) FROM ULUNDI PLAZA TAXI RANK TURN RIGHT TO JOIN PRINCESS MAGOGO TURN LEFT TO JOIN KING DINUZULU HIGHWAY JOIN R66 TURN RIGHT TO JOIN R34 PROCEED AND TURN LEFT TO JOIN R 33 AND TURN LEFT PROCEED AND TURN RIGHT AT BLOOD RIVER INTERSECTION, PROCEED TURN LEFT TO JOIN P483 TURN LEFT TO JOIN N11 TURN RIGHT TO JOIN ALLEN STREET JOIN MURCHISON STREET AND TURN TO NEWCASTLE TAXI RANK USING VOORTREKKER STREET DROP PASSENGERS, PICK UP PASSENGERS AND RETURN TO ULUNDI USING THE SAME ROUTE.
12.28	KZPRERC2798402 - ULUNDI TO LADYSMITH (LONG DISTANCE) FROM ULUNDI TAXI RANK TURN RIGHT TO JOIN PRINCESS MAGOGO STREET, TURN LEFT TO JOIN KING DINUZULU HIGHWAY, PROCEED TO ULUNDI 19 TURN RIGHT TO JOIN R34, PROCEED TO R33, PROCEED TO DUNDEE PROCEED TO R602, PROCEED TO N11 BECOMING NEWCASTLE ROAD, PROCEED TO LADYSMITH TAXI RANK ON QUEEN STREET OFF LOADING AND LOADING AND BACK TO ULUNDI USING THE SAME ROUTE.
12.29	KZPRERC2798206 - ULUNDI VIA KWADUVELA TO JOHANNESBURG (LONG DISTANCE) FROM ULUNDI TAXI RANK TURN RIGHT TO JOIN PRINCESS MAGOGO STREET AND TURN RIGHT TO JOIN KING DINIZULU HIGHWAY AND TURN LEFT TO JOIN P522 PROCEED TO MADAKA RESERVE, PROCEED TO MAME RESERVE, PROCEED WITH P522/R66 AND TURN LEFT TO P487 TO KWACEZA PROCEED TO PHANGODE RESERVE, PROCEED TO EZIMFABENI RESERVE, PROCEED TO DLABANE RESERVE PROCEED, TO DAMBA RESERVE PROCEED TO NHLONGA RESERVE, PROCEED TO KWABRUSH RESERVE, TURN WITH D1722 TO RESERVE, PROCEED TO KWADUVELA RESERVE PROCEED TO THULASIZWE/CEZA HOSPITAL, PROCEED TO MHONGOZINI SCHOOL PROCEED TO KWADUVELA LOADING PROCEED TO P487, TURN RIGHT TO JOIN R34, AND TURN RIGHT TOWARDS VRYHEID, AND TURN LEFT TO JOIN R33 TURN RIGHT PROCEED TO JOIN N11 PROCEED TO VOLKRUST PROCEED TO R23, PROCEED TO N3, PROCEED TO M2 PROCEED TO JOIN RISSIK STREET PROCEED TO PARK CITY RANK, LOADING AND OFF LOADING ALONG THE ROAD AND TURN BACK TO ULUNDI USING THE SAME ROUTE.



LGKZNG33-2022-NOV

REGION: ALL

Application Number: APP0144366 1)

3) Applicant: T NZAMA ID NO. 9307166174086

Association: DURBAN LONG DISTANCE TAXI ASSOCIATION

Existing Licence Holder: NOT APPLICABLE **ID NO.** NOT APPLICABLE 5)

Type of application: NEW OPERATING LICENCE 7)

Vehicle Type: MINIBUS 9)

Region: DURBAN CENTRAL 11)

Gazette Number: LGKZNG33-2022-NOV 2)

4) Applicant Address:

SUITE 32 UMNGENI CENTRE 273 UMNGENIRD **DURBAN** 4001

Existing Licence Holder Address: 6) NOT APPLICABLE

Operating Licence Number: NOTAVAILABLE 8)

1 X 15 (SEATED) + 0 (STANDING) 10)

12.1 21004R11008Z10049758 - DURBAN TO JOHANNESBURG

FROM APPROVED TAXI RANK IN DURBAN TO WANDERERS STREET, JOHANNESBURG TO PARK CITY TAXI RANK NO. 2 DIRECT AND RETURN.

ROUTE: FROM CRABBE STREET / OSBORNE STREET TAXI RANK INTO FIRST AVENUE, EPSOME ROAD, UMGENI ROAD, LEOPOLD STREET, INTO AND ALONG N3 BY PASSING PIETERMARTIZBURG, HARRISMITH TO M2 WEST JOHANNESBURG, INTO AND ALONG HARROW ROAD, ANDERSON STREET, TROY STREET, PLAIN STREET, WANDERERS STREET, TO WANDERERS STREET TAXI RANK JOHANNESBURG AND RETURN.

RETURN TRIP

ROUTE: FROM WANDERERS STREET TAXI RANK INTO PLAIN STREET, TROY STREET, ANDERSON STREET, INTO AND ALONG HARROW ROAD, INTO AND ALONG M2 EAST, INTO AND ALONG M3 PASSING HARRISMITH, AND PIETERMARITZBURG TO DURBAN, INTO OLD DUTCH ROAD, ALICE STREET, LEFT INTO ALBERT STREET, UMGENI ROAD INTO CRABBE STREET / OSBORNE STREET TAXI RANK.

21004R21004R00049732 - DURBAN TO KRANSKOP 12.2

FROM CARTWRIGHT FLATS TAXI RANK, INTO UMGENI ROAD TURN INTO ARGYLE ROAD AND JOIN M4 PROCEED TO N2 AT BALLITO, PROCEED ALONG N2 INTO AND ALONG R74 BY PASSING STANGER TO KRANSKOP, RIGHT INTO MAIN ROAD KRANSKOP TO KRANSKOP TAXI RANK AND RETURN.

FROM KRANSKOP TAXI RANK, INTO MAIN ROAD, INTO AND ALONG R74 BY PASSING STANGER, INTO AND ALONG N2, JOIN M4 AT BALLITO, PROCEED ALONG M4 TO DURBAN, RIGHT INTO ARGYLE ROAD, LEFT INTO UMGENI ROAD, RIGHT INTO LEOPOLD STREET, RIGHT INTO WARWICK AVENUE, RIGHT INTO ALICE STREET, LEFT INTO ALBERT STREET TO CARTWRIGHT FLATS TAXI RANK.

12.3

21004R21004R00049746 - DURBAN TO MANGUZA FROM APPROVED TAXI RANKS IN DURBAN TO APPROVED TAXI RANKS IN MANGUZA DIRECT AND RETURN.

FROM CARTWRIGHT FLATS TAXI RANK INTO UMGENI ROAD TURN INTO ARGYLE ROAD AND JOIN M4 PROCEED TO N2 AT BALLITO, INTO AND ALONG N2, INTO AND ALONG R38, INTO AND ALONG R38 BY PASSING JOZINI INTO AND ALONG R22 TO KWANGWANASE, INTO MAIN ROAD KWANGWANASE TO KWANGWANSE TAXI RANK AND RETURN.

RETURN

FROM KWANGWANASE TAXI RANK INTO MAIN ROAD, INTO AND ALONG R22, INTO AND ALONG R38 PASSING JOZINI, INTO AND ALONG N2, JOIN M4 AT BALLITO, PROCEED ALONG M4 TO DURBAN, RIGHT INTO ARGYLE STREET, LEFT INTO UMGENI ROAD, RIGHT INTO LEOPOLD STREET, RIGHT INTO WARWICK AVENUE, RIGHT INTO ALICE STREET, LEFT INTO ALBERT STREET, TO CARTWRIGHT FLATS TAXI RANK.

12.4

21004R21004R00049751 - DURBAN TO PONGOLA APPROVED TAXI RANKS IN DURBAN TO APPROVED TAXI RANKS IN PONGOLA DIRECT AND RETURN.

FROM CARTWRIGHT FLATS TAXI RANK, INTO UMGENI ROAD, INTO ARGYLE ROAD JOIN M4 PROCEED TO N2 AT BALLITO, INTO AND ALONG N2 TO PONGOLA, TURNING INTO PONGOLA TAXI RANK AND RETURN.

FROM PONGOLA TAXI RANK, INTO AND ALONG N2, JOIN M4 AT BALLITO, PROCEED ALONG M4 TO DURBAN, RIGHT INTO ARGYLE ROAD, LEFT INTO UMGENI ROAD, RIGHT INTO LEOPOLD STREET, RIGHT INTO WARWICK AVENUE, RIGHT INTO ALICE STREET LEFT INTO ALBERT STREET, INTO CARTWRIGHT FLATS TAXI RANK.

12.5

21004R21004R00049757 - DURBAN TO FICKSBURG FROM APPROVED TAXI RANK IN DURBAN TO APPROVED TAXI RANK IN FICKSBURG DIRECT AND RETURN FORWARD TRIP

ROUTE: FROM CARTWRIGHT FLATS TAXI RANK INTO AND ALONG UMGENI ROAD RIGHT INTO AND ALONG LEOPOLD STREET INTO AND ALONG N3 TO HARRISMITH INTO AND ALONG R712, INTO AND ALONG R711 VIA FOURIESBERG, INTO AND ALONG R26 TO FICKSBURG, INTO MC CABE STREET, INTO AND ALONG TOORN STREET TO TAXI RANK IN FICKSBURG AND RETURN.

ROUTE: FROM FICKSBURG TAXI RANK INTO AND ALONG TOORN STREET, INTO MCCABE STREET INTO AND ALONG R26, INTO AND ALONG R711 VIA FICKSBURG, INTO AND ALONG R712 TO HARRISMITH INTO AND ALONG N3 TO DURBAN, INTO OLD DUTCH ROAD, ALICE STREET, LEFT INTO ALBERT STREET, INTO CARTWRIGHT FLATS TAXI RANK.

ALTERNATIVELY: VIA PINETOWN ON RETURN TRIPS TO DURBAN (DROP PASSENGERS ONLY):
FROM FICKSBURG TAXI RANK...TO N3 INTO AND ALONG M13 TO PINETOWN INTO AND ALONG OLD MAIN ROAD RIGHT INTO CROMPTON STREET TO
M13, JOIN N3 AT PARADISE VALLEY INTO AND ALONG N3 TO DURBAN, INTO OLD DUTCH ROAD, ALICE STREET LEFT INTO ALBERT STREET TO CARTWRIGHT FLATS TAXI RANK

NO PASSENGERS TO BE PICKED UP IN PINETOWN

21004R21004R00049761 - CHARTER SERVICE 12.6

DURBAN TO POINTS WITHIN THE PROVINCE OF KZN ONLY. NO PICKING UP OR SETTING DOWN OF PASSENGERS EN ROUTE.

12.7

21004R21007X10049753 - DURBAN TO HLABISA FROM CRABBE STREET TAXI RANK LEFT INTO OSBORNE STREET, INTO FIRST AVENUE / STAMFORDHILL ROAD INTO ARGYLE ROAD JOIN M4 PROCEED TO N2 AT BALLITO, INTO AND ALONG N2 TO R618 AT MTUBATUBA, INTO AND ALONG R618 TO TAXI RANK AT HLABISA AND RETURN.

FROM HEABISA TAXI BANK INTO AND ALONG R618. INTO AND ALONG N2. JOIN M4 AT BALLITO, PROCEED ALONG M4 TO DURBAN, RIGHT INTO ARGYLE ROAD, LEFT INTO UMGENI ROAD, RIGHT INTO LEOPOLD STREET, RIGHT INTO WARWICK AVENUE, RIGHT INTO ALICE STREET, LEFT INTO ALBERT STREET, UMGENI ROAD TO CRABBE STREET TAXI RANK.



LGKZNG33-2022-NOV

REGION: ALL

12.8 21004R2100BF10049739 - DURBAN TO LADYSMITH/ EMNAMBITHI

> FROM CRABBE STREET TAXI RANK, INTO OSBORNE STREET INTO FIRST AVENUE, JOIN EPSOME ROAD, UMGENI ROAD INTO LEOPOLD STREET, JOIN N3 AND PROCEED ALONG N3, FROM N3 ONTO R103 AT COLENSO JOIN N11 INTO LADYSMITH AND TURN AT QUEEN STREET TO LADYSMITH TAXI RANK AND RETURN

FROM LADYSMITH TAXI RANK INTO QUEEN STREET, INTO N11, INTO AND ALONG R103, JOIN N3 AT COLENSO, INTO AND ALONG N3 TO DURBAN, INTO OLD DUTCH ROAD, ALICE STREET, LEFT INTO ALBERT STREET, UMGENI ROAD TO CRABBE STREET TAXI RANK.

21004R2100CQ10049742 - DURBAN TO MANDENI FROM APPROVED TAXI RANK IN DURBAN TO APPROVED TAXI RANK IN MANDINI DIRECT AND RETURN

FORWARD TRIP.

ROUTE: FROM CARTWRIGHT FLATS TAXI RANK INTO UMGENI ROAD TURN INTO ARGYLE ROAD AND JOIN M4 PROCEED TO N2 AT BALLITO, INTO AND ALONG N2 UNTIL R245, INTO AND ALONG R245 VIA DARNALL TO R102, INTO AND ALONG R102 TO R258 INTO MANDINI, INTO AND ALONG MAIN ROAD MANDINI TO AMATIKULU RANKING AT THE MANDINI TAXI RANK AND RETURN.

RETURN TRIP

ROUTE: FROM MANDINI TAXI RANK INTO AND ALONG MAIN ROAD FROM AMATIKULU, INTO R258, INTO AND ALONG R102 VIA DARNALL INTO AND ALONG R245, INTO N2, JOIN M4 AT BALLITO, PROCEED ALONG M4 TO DURBAN, RIGHT INTO ARGYLE ROAD, LEFT INTO UMGENI ROAD, RIGHT INTO LEOPOLD STREET, RIGHT INTO WARWICK AVENUE, RIGHT INTO ALICE STREET, LEFT INTO ALBERT STREET TO CARTWRIGHT FLATS TAXI RANK.

12.10 21004R2100F510049737 - DURBAN TO NEWCASTLE

FROM CRABBE STREET TAXI RANK, INTO OSBORNE STREET, INTO FIRST AVENUE INTO EPSOME ROAD AND TURN INTO LEOPOLD STREET, INTO AND ALONG N3 AND PROCEED TO R103 AT COLENSO INTO AND ALONG R103, INTO AND ALONG N11 TO NEWCASTLE, TURN INTO ALLEN STREET, INTO KIRKLAND STREET, VOORTREKKER STREET TO NEWCASTLE TAXI RANK AND RETURN.

RETURN

FROM NEWCASTLE TAXI RANK INTO VOORTREKKER STREET, INTO KIRKLAND STREET, INTO ALLEN STREET, INTO AND ALONG N11, INTO AND ALONG R103, JOIN N3 AT COLENSO, INTO AND ALONG N3 TO DURBAN, INTO OLD DUTCH ROAD, ALICE STREET

21004B22027Q10049750 - DUBBAN TO STANGER 12.11

FROM APPROVED TAXI RANK IN DURBAN TO APPROVED TAXI RANK IN STANGER DIRECT AND RE TURN

ROUTE: FROM CARTWRIGHT FLATS TAXI RANK INTO UMGENI ROAD TURN INTO ARGYLE ROAD AND JOIN M4, INTO AND ALONG M4, INTO R214 VIA UMHLALI, JOIN R102 VIA SHAKASKRAAL TURN INTO CHIEF ALBERT LUTHULI STREET INTO BALCOMBE ROAD TO KWA DUKUZA/STANGER TAXI RANK AND RETURN.

ROUTE: FROM KWADUKUZA / STANGER TAXI RANK INTO BALCOMBE ROAD, INTO CHIEF ALBERT LUTHULI STREET, JOIN THE R102 VIA SHAKASKRAAL, INTO R214 VIA UMHLALI , INTO AND ALONG M4 TO DURBAN, INTO ARGYLE ROAD, LEFT INTO UMGENI ROAD, RIGHT INTO LEOPOLD STREET, RIGHT INTO WARWICK AVENUE, RIGHT INTO ALICE STREET LEFT INTO ALBERT STREET, INTO CARTWRIGHT FLATS TAXI RANK.

21004R2206LS00049749 - DURBAN TO MKUZE

FROM APPROVED TAXI RANK IN DURBAN TO APPROVED TAXI RANK IN MKUZE DIRECT AND RETURN.

FROM CARTWRIGHT FLATS TAXI RANK INTO UMGENI ROAD TURN INTO ARGYLE ROAD AND JOIN M4 PROCEED TO N2 AT BALLITO, INTO AND ALONG N2 RIGHT INTO MKUZE MAIN ROAD, INTO EAGLE AVENUE TO MKUZE TAXI RANK AND RETURN.

FROM MKUZE TAXI RANK INTO EAGLE AVENUE, INTO MAIN ROAD, INTO AND ALONG N2, JOIN M4 AT BALLITO, PROCEED ALONG M4 TO DURBAN, RIGHT INTO ARGYLE ROAD, LEFT INTO UMGENI ROAD, RIGHT INTO LEOPOLD STREET, RIGHT INTO WARWICK AVENUE, RIGHT INTO ALICE STREET, LEFT INTO ALBERT STREET TO CARTWRIGHT FLATS TAXI RANK.

21004R2206Y410049743 - DURBAN TO MELMOTH FROM APPROVED TAXI RANKS IN DURBAN TO APPROVED TAXI RANK IN MELMOTH DIRECT AND RETURN.

FROM CRABBE STREET TAXI RANK, LEFT INTO OSBORNE, INTO FIRST AVENUE / STAMFORDHILL ROAD INTO ARGYLE ROAD JOIN M4 PROCEED TO N2 AT BALLITO, INTO AND ALONG N2 TO R66, INTO AND ALONG R66 TO MELMOTH, INTO AND VICTORIA STREET TO MELMOTH TAXI RANK AND RETURN.

FROM MELMOTH TAXI RANK INTO VICTORIA STREET, INTO AND ALONG R66, INTO AND ALONG N2, JOIN M4 AT BALLITO; PROCEED ALONG M4 TO DURBAN, RIGHT INTO ARGYLE ROAD, LEFT INTO UMGENI ROAD, RIGHT INTO LEOPOLD STREET, RIGHT IN TO WARWICK AVENUE, RIGHT INTO ALICE STREET, LEFT INTO ALBERT STREET, INTO UMGENI ROAD TO CRABBE STREET TAXI RANK.

12 14 21004R22071P10049740 - DURBAN TO GINGINDLOVU

FROM APPROVED TAXI RANK IN DURBAN TO APPROVED TAXI RANK IN GINGINDLOVU DIRECT AND RETURN

FORWARD TRIP ROUTE: FROM CRABBE STREET TAXI RANK, INTO OSBORNE STREET, INTO FIRST AVENUE / STAMFORDHILL ROAD INTO ARGYLE ROAD JOIN M4 PROCEED TO N2 AT BALLITO, PROCEED ALONG THE N2 TO R258, INTO AND ALONG R258, INTO AND ALONG ROAD R102 TO MAIN STREET, GINGINDLOVU, CONTINUE ALONG MAIN STREET TO GINGINDLOVU TAXI RANK AND RETURN.

RETURN TRIP ROUTE: FROM GINGINDLOVU TAXI RANK INTO MAIN STREET, INTO AND ALONG R102, INTO AND ALONG R258, INTO N2, JOIN M4 AT BALLITO, PROCEED ALONG M4 TO DURBAN, RIGHT INTO ARGYLE ROAD, LEFT INTO UMGENI ROAD, RIGHT INTO LEOPOLD STREET, RIGHT INTO WARWICK AVENUE, RIGHT INTO ALICE STREET, LEFT INTO ALBERT STREET, INTO UMGENI ROAD TO CRABBE STREET TAXI RANK.



LGKZNG33-2022-NOV

REGION: ALL

12.15

21004R22074410049747 - DURBAN TO MTUBATUBA FROM APPROVED TAXI RANK IN DURBAN TO APPROVED TAXI RANK IN MTUBATUBA DIRECT AND RETURN FORWARD TRIP.

ROUTE: FROM CRABBE STREET TAXI RANK, LEFT INTO OSBORNE STREET INTO FIRST AVENUE / STAMFORDHILL ROAD INTO ARGYLE ROAD JOIN M4 PROCEED TO N2 AT BALLITO, INTO AND ALONG N2 TO BHOBOZA ROAD (MTUBATUBA) INTO AND ALONG BHOBOZA ROAD, INTO AND ALONG RIVERVIEW ROAD, INTO AND ALONG JOHN ROSS ROAD, INTO AND ALONG NYATHI RÓAD TO MTUBATUBA TAXI RANK AND RETURN.

ROUTE: FROM MTUBATUBA TAXI RANK, INTO AND ALONG NYATHI ROAD, INTO AND ALONG JOHN ROSS ROAD, INTO AND ALONG RIVERVIEW ROAD, INTO AND ALONG BHOBOZA ROAD, INTO AND ALONG N2, JOIN M4 AT BALLITO, PROCEED ALONG M4 TO DURBAN, RIGHT INTO ARGYLE ROAD, LEFT INTO UMGENI ROAD, RIGHT INTO LEOPOLD STREET, RIGHT INTO WARWICK AVENUE, RIGHT INTO ALICE STREET, LEFT INTO ALBERT STREET, UMGENI ROAD TO CRABBE STREET TAXI RANK

21004B22076I10049752 - DURBAN TO NONGOMA 12.16

FROM APPROVED TAXI RANK IN DURBAN TO APPROVED TAXI RANK IN NONGOMA

FORWARD TRIP

ROUTE: FROM CRABBE STREET TAXI RANK LEFT INTO OSBORNE STREET, INTO FIRST AVENUE / STAMFORDHILL ROAD INTO ARGYLE ROAD AND JOIN M4 PROCEED TO N2 AT BALLITO, INTO AND ALONG N2 TO R66, INTO AND ALONG R66 BY PASSING ESHOWE, INTO AND ALONG R34, TURN TO R66 TO NONGOMA BY PASSING ULUNDI TO NONGOMA TAXI RANK AND RETURN.

ROUTE: FROM NONGOMA TAXI RANK, TURN INTO R66 BY PASSING ULUNDI, INTO AND ALONG R34, INTO AND ALONG R66 BY PASSING ESHOWE, INTO AND ALONG N2, JOIN M4 AT BALLITO, PROCEED ALONG M4 TO DURBAN, RIGHT INTO ARGYLE ROAD, LEFT INTO UMGENI ROAD, RIGHT INTO LEOPOLD STREET, RIGHT INTO WARWICK AVENUE, RIGHT INTO ALICE STREET, LEFT INTO ALBERT STREET, UMGENI ROAD, TO CRABBE STREET TAXI RANK.

21004B2207BP10049733 - DURBAN TO DUNDEE 12.17

> FROM CRABBE STREET TAXI RANK, INTO OSBORNE STREET, INTO FIRST AVENUE JOIN EPSOME ROAD, UMGENI ROAD INTO LEOPOLD STREET JOIN N3 AND PROCEED ALONG N3 TO R103 AT COLENSO, ALONG R103, JOIN N11 PROCEED TO R692 TO DUNDEE INTO AND ALONG R68, INTO DUNDEE AND TURN TO VICTORIA STREET TAXI RANK IN DUNDEE AND RETURN.

FROM VICTORIA STREET TAXI RANK INTO AND ALONG R68, INTO AND ALONG R692, INTO AND ALONG N11, INTO AND ALONG R103, JOIN N3 AT COLENSO, INTO AND ALONG N3 TO DURBAN, OLD DUTCH ROAD, ALICE STREET, LEFT INTO ALBERT STREET, UMGENI ROAD TO CRABBE STREET

12.18 21004R2207FP10049745 - DURBAN TO BABANANGO

FROM APPROVED TAXI RANK IN DURBAN TO APPROVED TAXI RANK IN BABANANGO DIRECT AND RETURN.

FROM CARTWRIGHT FLATS TAXI RANK INTO UMGENI ROAD TURN INTO ARGYLE ROAD AND JOIN M4 PROCEED TO N2 AT BALLITO, INTO AND ALONG THE N2 TO R66, INTO AND ALONG R66, LEFT INTO AND ALONG R68 TO TAXI RANK AT BABANANGO AND RETURN.

RETURN TRIP

FROM BABANANGO TAXI RANK INTO AND ALONG R68, INTO AND ALONG R66, INTO N2, JOIN M4 AT BALLITO; PROCEED ALONG M4 TO DURBAN, RIGHT INTO ARGYLE ROAD, LEFT INTO UMGENI ROAD, RIGHT INTO LEOPOLD STREET, RIGHT INTO WARWICK AVENUE, RIGHT INTO ALICE STREET, LEFT INTO ALBERT STREET, TO CARTWRIGHT FLATS TAXI RANK.

21004R2207J510049756 - DURBAN TO VRYHEID 12.19

FROM APPROVED TAXI RANK IN DURBAN TO APPROVED TAXI RANK IN VRYHEID DIRECT AND RETURN FORWARD TRIF

BOUTE: FROM CRABBE STREET TAXI RANK LEFT INTO OSBORNE STREET. INTO FIRST AVENUE. STAMFORDHILL ROAD JOIN M4 PROCEED TO N2 AT BALLITO INTO AND ALONG N2, TO R66 VIA GINGINDLOVU INTO AND ALONG R34 VIA MELMOTH AND CONTINUE TO VRYHEID EAST ON R34 JOIN STRETCH STREET AND TURN AT BOCRET STREET TO VRYHEID TAXI RANK AND RETURN.

ROUTE: FROM VRYHEID TAXI RANK INTO BOCRET STREET, INTO STRETCH STREET, INTO R34 WEST, INTO AND ALONG R34 VIA MELMOTH, INTO AND ALONG R66 VIA GINGINDLOVU, INTO AND ALONG N2, JOIN M4 AT BALLITO, PROCEED ALONG M4 TO DURBAN, RIGHT INTO ARGYLE ROAD, LEFT INTO UMGENI ROAD, RIGHT INTO LEOPOLD STREET, RIGHT INTO WARWICK AVENUE, RIGHT INTO ALICE STREET, LEFT INTO ALBERT STREET, UMGENI ROAD TO CRABBE STREET TAXI RANK.

NB: RETURN JOURNEY

THE RETURN TRIP IS THE FORWARD TRIP IN REVERSE SAVE AND EXCEPT WHERE ONE WAY STREETS IN CITY AREAS DO NOT ALLOW THIS WHEREUPON THE ROUTE SHALL BE AS CLOSE AS POSSIBLE TO THAT OF THE FORWARD TRIP AND AS PRESCRIBED BY THE RELEVANT LOCAL AUTHORITY.

21004R2207TM10049736 - DURBAN TO HLUHLUWE 12.20

FROM CRABBE STREET TAXI RANK, INTO OSBORNE STREET, INTO FIRST AVENUE / STAMFORDHILL ROAD INTO ARGYLE ROAD JOIN M4 PROCEED TO N2 AT BALLITO, INTO AND ALONG N2 TO R22 AT HLUHLUWE INTO MAIN ROAD HLULUWE, INTO HLULUWE TAXI RANK AND RETURN.

FROM HLULUWE TAXI RANK, INTO MAIN ROAD, INTO AND ALONG R22, INTO AND ALONG N2, JOIN M4 AT BALLITO; PROCEED ALONG M4 TO DURBAN, RIGHT INTO ARGYLE ROAD, LEFT INTO UMGENI ROAD, RIGHT INTO LEOPOLD STREET, RIGHT INTO WARWICK AVENUE, RIGHT INTO ALICE STREET, LEFT INTO ALBERT STREET, INTO UMGENI ROAD TO CRABBE STREET TAXI RANK

12.21 21004R2207W310049734 - DURBAN TO RICHARDS BAY

FROM CRABBE STREET TAXI RANK, INTO OSBORNE STREET, INTO FIRST AVENUE / STAMFORDHILL ROAD INTO ARGYLE ROAD JOIN M4 PROCEED TO N2 AT BALLITO, INTO AND ALONG N2 TO R34, INTO AND ALONG R34 (JOHN ROSS HIGHWAY), INTO AND ALONG BULLION ROAD, INTO KRUGER RAND ROAD TO RICHARDSBAY TAXI RANK AND RETURN.

FROM RICHARDSBAY TAXI RANK, INTO KRUGER RAND ROAD, INTO AND ALONG BULLION ROAD, ALONG R34 (JOHN ROSS HIGHWAY), INTO AND ALONG N2, JOIN M4 AT BALLITO, PROCEED ALONG M4 TO DURBAN, RIGHT INTO ARGYLE ROAD, LEFT INTO UMGENI ROAD, RIGHT INTO LEOPOLD STREET, RIGHT INTO WARWICK AVENUE, RIGHT INTO ALICE STREET, LEFT INTO ALBERT STREET, INTO UMGENI ROAD INTO CRABBE STREET TAXI



LGKZNG33-2022-NOV

REGION: ALL

12.22

21004R2207XJ10049741 - DURBAN TO EMPANGENI FROM APPROVED TAXI RANK IN DURBAN TO APPROVED TAXI RANKS IN EMPANGENI DIRECT AND RETURN.

FROM CRABBE STREET TAXI RANK, INTO OSBORNE STREET, INTO FIRST AVENUE / STAMFORDHILL ROAD INTO ARGYLE ROAD JOIN M4 PROCEED TO N2 AT BALLITO, INTO AND ALONG N2 TO R66, INTO AND ALONG R66 BY PASSING GINGINDLOVU, INTO ALONG R102 TO EMPANGENI, LEFT INTO AND ALONG JOHN ROSS HIGHWAY TO EMPANGENI "A" TAXI RANK AND RETURN.

FROM EMPANGENI "A" TAXI RANK INTO AND ALONG JOHN ROSS HIGHWAY, RIGHT INTO R102, INTO AND ALONG R66 BY PASSING GINGINDLOVU, INTO AND ALONG N2, JOIN M4 AT BALLITO, PROCEED ALONG M4 TO DURBAN, RIGHT INTO ARGYLE ROAD, LEFT INTO UMGENI ROAD, RIGHT INTO LEOPOLD STREET, RIGHT INTO WARWICK AVENUE, RIGHT INTO ALICE STREET, LEFT INTO ALBERT STREET, INTO UMGENI ROAD TO CRABBE STREET TAXI

FROM CRABBE STREET TAXI RANK, INTO OSBORNE STREET, INTO FIRST AVENUE / STAMFORDHILL ROAD INTO ARGYLE ROAD JOIN M4 PROCEED TO N2 AT BALLITO, INTO AND ALONG N2 TO R66, INTO AND ALONG R66 BY PASSING GINGINDLOVU INTO AND ALONG R102, INTO AND ALONG TANNER ROAD (EMPANGENI RAIL), TO "B" RANK EMPANGENI RAIL AND RETURN.

RETURN

FROM "B" RANK EMPANGENI RAIL INTO AND ALONG TANNER ROAD, INTO AND ALONG R102, INTO AND ALONG R66 BY PASSING GINGINDLOVU, INTO N2, JOIN M4 AT BALLITO, PROCEED ALONG M4 TO DURBAN, RIGHT INTO ARGYLE ROAD, INTO UMGENI ROAD, RIGHT INTO LEOPOLD STREET, RIGHT INTO WARWICK AVENUE, RIGHT INTO ALICE STREET, LEFT INTO ALBERT STREET, INTO UMGENI ROAD TO CRABBE STREET TAXI RANK.

12.23 21004B7100MF10049760 - DURBAN TO WELKOM.

ROUTE: FROM CARTWRIGHT FLATS TAXI RANK INTO AND ALONG UMGENI ROAD, RIGHT INTO AND ALONG LEOPOLD STREET INTO AND ALONG N3 TO HARRISMITH, INTO AND ALONG N5 VIA BETHLEHEM, SENEKAL, INTO AND ALONG R70 VIA VENTERSBERG, INTO AND ALONG R73 VIA VIRGINIA INTO AND ALONG POWER ROAD TO CONSTANTIA / MOTHUSI ROAD TO TAXI RANK IN WELKOM AND RETURN.

ROUTE: FROM WELKOM TAXI RANK INTO CONSTANTIA / MOTHUSI ROAD, INTO AND ALONG POWER ROAD, INTO AND ALONG R73 VIA VIRGINIA, INTO AND ALONG R70 VIA VENTERSBERG, INTO AND ALONG N5 VIA SENEKAL AND BETHLEHEM, INTO HARRISMITH, INTO AND ALONG N3 TO DURBAN, INTO OLD DUTCH ROAD, ALICE STREET, LEFT INTO ALBERT STREET, INTO CARTWRIGHT FLATS TAXI RANK.

ALTERNATIVELY: VIA PINETOWN ON RETURN TRIPS TO DURBAN (DROP PASSENGERS ONLY)

FROM WELKOM...TO N3 INTO AND ALONG M13 TO PINETOWN INTO AND ALONG OLD MAIN ROAD RIGHT INTO CROMPTON STREET TO M13, JOIN N3 AT PARADISE VALLEY INTO AND ALONG N3 TO DURBAN INTO OLD DUTCH ROAD, ALICE STREET TO CARTWRIGHT FLATS TAXI RANK

PASSENGERS TO BE PICKED UP IN PINETOWN

NB: RETURN JOURNEY
THE RETURN TRIP IS THE FORWARD TRIP IN REVERSE SAVE AND EXCEPT WHERE ONE WAY STREETS IN CITY AREAS DO NOT ALLOW THIS WHER EUPON THE ROUTE SHALL BE AS CLOSE AS POSSIBLE TO THAT OF THE FORWARD TRIP AND AS PRESCRIBED BY THE RELEVANT LOCAL AUTHORITY.

12.24 21004R7203CE10049759 - DURBAN TO QWA QWA

FROM APPROVED TAXI RANK IN DURBAN TO APPROVED TAXI RANK IN QWAQWA DIRECT AND RETURN FORWARD TRIP.

ROUTE: FROM CARTWRIGHT FLATS TAXI RANK INTO AND ALONG UMGENI ROAD, INTO AND ALONG LEOPOLD STREET, INTO AND ALONG N3 TO HARRISMITH FROM HARRISMITH ALONG R712, INTO AND ALONG R57 TO PHUTHADITJABA INTO AND ALONG MAMPOI STREET TO QWAQWA TAXI RANK AND RETURN

ERNATIVELY ...INTO AND ALONG N3 TO R74, INTO AND ALONG R74, TO R712, INTO AND ALONG R712, INTO AND ALONG R57 TO PHUTHADITJABA,

MAMPOI STREET TO QWAQWA TAXI RANK AND RETURN.

ROUTE: FROM QWAQWA TAXI RANK INTO AND ALONG MAMPOI STREET, INTO AND ALONG R57, INTO AND ALONG R712 TO HARRISMITH, INTO AND ALONG N3 TO DURBAN, INTO OLD DUTCH ROAD, ALICE STREET, LEFT INTO ALBERT STREET, INTO CARTWRIGHT FLATS TAXI RANK.

ALTERNATIVELY: VIA PINETOWN ON RETURN TRIPS TO DURBAN (DROP PASSENGERS ONLY).

FROM: QWAQWA TAXI RANK...TO N3 INTO AND ALONG M13 TO PINETOWN INTO AND ALONG OLD MAIN ROAD RIGHT INTO CROMPTON STREET TO M13, JOIN N3 AT PARADISE VALLEY INTO AND ALONG N3 TO DURBAN INTO OLD DUTCH ROAD, ALICE STREET LEFT INTO ALBERT STREET TO CARTWRIGHT FLATS TAXI RANK NO PASSENGERS TO BE PICKED UP IN PINETOWN.

12.25

2206LS2206YW10049731 - DURBAN TO MAHLABATHINI
FROM CRABBE STREET TAXI RANK, INTO OSBORNE STREET, INTO FIRST AVENUE / STAMFORDHILL ROAD INTO ARGYLE ROAD AND JOIN M4
PROCEED TO N2 AT BALLITO, INTO AND ALONG N2 TO R66, INTO AND ALONG R66 BY PASSING ESHOWE, INTO AND ALONG R34, RIGHT INTO AND
ALONG R66 TO ULUNDI, INTO PRINCESS MAGOGO STREET TO ULUNDI TAXI RANK AND RETURN.

FROM ULUNDI TAXI RANK INTO PRINCESS MGOGO STREET. INTO AND ALONG R66. INTO AND ALONG R34. INTO AND ALONG R66 BY PASSING ESHOWE, INTO AND ALONG N2, JOIN M4 AT BALLITO, PROCEED ALONG M4 TO DURBAN, RIGHT INTO ARGYLE ROAD, LEFT INTO UMGENI ROAD, RIGHT INTO LEOPOLD STREET, RIGHT INTO WARWICK AVENUE, RIGHT INTO ALICE STREET, LEFT INTO ALBERT STREET, INTO UMGENI ROAD TO CRABBE STREET TAXI RANK

2206LS22071P10053699 - DURBAN TO GINGINDLOVU 12.26

FROM APPROVED TAXI RANK IN DURBAN TO APPROVED TAXI RANK IN GINGINDLOVU DIRECT AND RETURN.

ROUTE: FROM CRABBE STREET TAXI RANK, INTO OSBORNE STREET, INTO FIRST AVENUE/STAMFORDHILL ROAD INTO ARGYLE ROAD JOIN M4 PROCEED TO N2 AT BALLITO, PROCEED ALONG THE N2 TO R258, INTO AND ALONG R258, INTO AND ALONG ROAD R102 TO MAIN STREET, GINGINDLOVU, CONTINUE ALONG MAIN STREET TO GINGINDLOVU TAXI RANK AND RETURN.

RETURN TRIP

ROUTE: FROM GINGINDLOVU TAXI RANK INTO MAIN STREET, INTO AND ALONG R258, INTO N2, JOIN M4 AT BALLITO; PROCEED ALONG M4 TO DURBAN, RIGHT INTO ARGYLE ROAD, LEFT INTO UMGENI ROAD, RIGHT INTO LEOPOLD STREET, RIGHT INTO WARWICK AVENUE, RIGHT INTO ALICE STREET, LEFT INTO ALBERT STREET, INTO UMGENI ROAD TO CRABBE STREET TAXI RANK.



LGKZNG33-2022-NOV

REGION: ALL

12.27

2206LS22071T10049748 - DURBAN TO ESHOWE FROM APPROVED TAXI RANK IN DURBAN TO APPROVED TAXI RANK IN ESHOWE DIRECT AND RETURN.

FROM CRABBE STREET TAXI RANK, LEFT INTO OSBORNE STREET INTO FIRST AVENUE / STAMFORDHILL ROAD INTO ARGYLE ROAD JOIN M4 PROCEED TO N2 AT BALLITO, CONTINUE ALONG N2 TO R66, INTO AND ALONG R66, TO ESHOWE, INTO AND ALONG JOHN ROSS HIGHWAY, INTO OSBORNE ROAD TO ESHOWE TAXI RANK AND RETURN.

FROM ESHOWE TAXI RANK INTO OSBORNE ROAD, INTO AND ALONG JOHN ROSS HIGHWAY, INTO AND ALONG R66, INTO AND ALONG N2, JOIN M4 AT BALLITO, PROCEED ALONG M4 TO DURBAN, RIGHT INTO ARGYLE ROAD, LEFT INTO UMGENI ROAD, RIGHT INTO LEOPOLD STREET, RIGHT INTO WARWICK AVENUE, RIGHT INTO ALICE STREET, LEFT INTO ALBERT STREET, UMGENI ROAD TO CRABBE STREET TAXI RANK.

12.28 KZPRERC2728038 - DURBAN TO STANDERTON.

FROM OSBORNE ROAD TAXI RANK, LEFT TO FIRST AVENUE, BECOMES EPSOM ROAD, WHICH BECOMES INGUCE, RIGHT DAVID WEBSTER (LEOPOLD STREET), INTO N3, PASS MOOI RIVER OFF RAMP AND TURN RIGHT TO N11, INTO LYELL STREET, LYELL STREET BECOMES N11, PASS NEWCASTLE, LEFT TO ADELADE TAMBO STREET, PASS VOLKSRUST, RIGHT TO GOVAN MBEKLDRIVE, INTO R23 PASS PERDEKOP, R23 BECOMES R546, RIGHT TO VRY STREET, RIGHT TO BURGER STREET INTO BURGER STREET INTO BURGER STREET INTO BURGER STREET TAXI RANK.

RETURN ROUTE.

FROM STANDERTON TAXI RANK IN BURGER STREET, INTO MONANI MASIYELA STREET, LEFT TO VRY STREET, LEFT TO R23, RIGHT TO ADELADE TAMBO STREET, LEFT TO N11 OFF RAMP AND TURN LEFT TO R103, PASS ROOSBOM AND COLENSO OFF RAMP AND LEFT TO N3, PASS ALL PLACES MENTIONED BEFORE ON N3, LEFT TO OLD DUTCH ROAD, INTO JOHANNES NKOSI (ALICE STREET), LEFT TO INGCUCE (ALBERT STREET), INTO UMNGENI ROAD, LEFT TO CRABBE STREET TAXI RANK.

12.29 KZPRERC2728283 - DURBAN TO WITBANK.

FROM OSBORNE ROAD TAXI RANK, LEFT TO FIRST AVENUE, BECOMES EPSOM ROAD, WHICH BECOMES INGUCE, RIGHT DAVID WEBSTER (LEOPOLD STREET, INTO N3, PASS MOOI RIVER OFF RAMP AND TURN RIGHT TO R103, PASS COLENSO, PASS ROOSBOM OFF RAMP AND TURN RIGHT TO N11, INTO LYELL STREET, LYELL STREET BECOMING N11, PASS LADYSMITH, PASS NEWCASTLE, PASS CHARLESTOWN, PASS VOLKSRUST, PASS AMERSFORT, PASS ERMELO, PASS HENDRINA, LEFT TO R38, RIGHT TO R542, RIGHT TO R544, RIGHT TO BEAUTY AVENUE, TO DUVAN TAXI RANK IN WITBANK.

RETURN ROUTE.

FROM DUVAN TAXI RANK IN WITBANK, LEFT TO BEAUTY STREET, LEFT TO R544, RIGHT TO M35, LEFT TO N17, RIGHT TO M35, INTO N11 OFF RAMP AND LEFT TO R103, PASS ROOSBOM AND COLENSO OFF RAMP AND LEFT TO N3, LEFT TO OLD DUTCH ROAD, INTO JOHANNES NKOSI (ALICE STREET), LEFT TO INGCUCE (ALBERT STREET), INTO UMNGENI ROAD, LEFT TO CRABBE STREET TAXI RANK.

12.30 KZPRERC2728577 - DURBAN TO VEREENIGING

FROM OSBORNE ROAD TAXI RANK, LEFT TO FIRST AVENUE, BECOMES EPSOM ROAD, WHICH BECOMES INGUCE, RIGHT DAVID WEBSTER (LEOPOLD STREET), INTO N3, PASS PIETERMARITZBURG, PASS MOOI RIVER, PASS HARRISMITH, PASS WARDEN, LEFT TO R54, LEFT TO R42, RIGHT TO GENERAL HERTZOG STREET, LEFT TO UNION STREET, TO VEREENIGING TAXI RANK (RS022) AND RETURN ON THE SAME ROUTE.

FROM VEREENIGING TAXI RANK (RS022), RIGHT TO GENERAL HERTZOG, RIGHT R54, TO N3, PASS ALL ABOVE MENTIONED PLACES THAT ARE ON THE N3 AND THEN LEFT TO OLD DUTCH ROAD, INTO JOHANNES NKOSI (ALICE STREET), LEFT TO INGUCE (ALBERT STREET), INTO UMGENI ROAD, LEFT TO CRABBE STREET TAXI RANK.



LGKZNG33-2022-NOV

1)	Application Number: APP0144418	2)	Gazette Number: LGKZNG33-2022-NOV		
3)	Applicant: DN NDEBELE ID NO. 7411106119086 Association: LINDELANI TAXI ASSOCIATION	4)	Applicant Address: 72 GUAVARICH CLOSE,WESTRICH NEWLANDS WEST KWA-ZULU NATAL 4037		
5)	Existing Licence Holder: NOT APPLICABLE ID NO. NOT APPLICABLE	6)	Existing Licence Holder Address: NOT APPLICABLE		
7)	Type of application: NEW OPERATING LICENCE	8)	Operating Licence Number: LGKZN1403001265		
9)	Vehicle Type: MINIBUS	10)	1 X 15 (SEATED) + 0 (STANDING)		
11)	Region: GREATER NORTH				
12.1	2206MK21004R00049185 - LINDELANI TO DURBAN METRO				
	N.B. ALL THE ROUTES BELOW (ROUTES 1-7) ORIGINATE FROM THE ABOVE ROUTES. A, B OR C. FORWARD ROUTE 1A INANDA ROAD (M21), INTO INANDA HIGHWAY, BACK INTO INANDA ROAD (M21) INTO SEA COW LAKE ROAD, RIGHT INTO NORTH COAST ROAD, INTO UMGENI ROAD, INTO SOLDIERS WAY, RIGHT INTO FIELD STREET AND PROCEED TO SOLDIERS WAY TAXI RANK, OR ALONG FIELD STREET, LEFT INTO LEOPOLD STREET, RIGHT INTO WARWICK AVENUE, LEFT INTO ETNA LANE PROCEEDING TO WARWICK AVENUE/CANONGATE ROAD TAXI RANK.				
12.2	21004R21004R00049190 - DURBAN METRO TO DURBAN METRO				
	ALTERNATIVELY FROM SOLDIERS WAY TAXI RANK, RIGHT INTO FIELD STREET, LEFT INTO LEOPOLD STREET, ALONG LEOPOLD STREET, INTO CANNONGATE ROAD, INTO THE N3, WESTBOUND, ALONG THE N3, INTO THE ON- RAMP TO THE N2, ALONG THE N2, LEFT INTO INANDA ROAD OFF RAMP, LEFT INTO INANDA ROAD (M21), INTO INANDA HIGHWAY AND CONTINUE AS PER ANY OF THE ABOVE ROUTES.				
12.3	2206MK2206M100049191 - LINDELANI TO POINT INANDA ROAD (M21), INTO INANDA HIGHWAY, BACK INTO INANDA ROAD (M21), INTO SEA COW LAKE ROAD, RIGHT INTO NORTH COAST ROAD, INTO UMGENI ROAD(R102), LEFT INTO ARGYLE ROAD, RIGHT INTO BRICKHILL ROAD, INTO POINT, INTO POINT ROAD, RIGHT INTO BAY TERRACE, RIGHT INTO STANGER STREET, LEFT INTO ORDNANCE ROAD, LEFT INTO SOLDIERS WAY, RIGHT INTO QUEEN STREET, RIGHT INTO FIELD STREET, AND PROCEED TO SOLDIERS WAY TAXI RANK, OR LEFT INTO LEOPOLD STREET, RIGHT INTO WARWICK AVENUE, LEFT INTO ETNA LANE AND PROCEED TO WARWICK AVENUE/CANONGATE ROAD TAXI RANK.				



LGKZNG33-2022-NOV

REGION: ALL

12.4

2206MK21004R00049182 - LINDELANI TO DURBAN FORWARD ROUTE A FROM AN INFORMAL RANK (KWANDLANZI) ON NEW ROAD, ALONG NEW ROAD, LEFT INTO VXAMU AVENUE, OR, (RIGHT INTO DUKUZA STREET, LEFT INTO STREET NO. 106604), RIGHT INTO STREET NO. 106487, ALONG STREET NO. 106487, TURN RIGHT INTO STREET NO. 106585, INTO STREET NO. 106583, RIGHT INTO INGCEBO DRIVE, LEFT INTO NEWLANDS EXPRESS WAY, RIGHT INTO KHANGELA STREET, ALONG KHANGELA STREET, RIGHT INTO NEWLANDS EXPRESS WAY, LEFT INTO CASTLEHILL DRIVE, LEFT INTO HILLDALE DRIVE, RIGHT INTO BRIARDALE DRIVE, RIGHT INTO INANDA

1.2 FROM AN INFORMAL RANK (KWANDLANZI) LINDELANI ON NEW ROAD, ALONG NEW ROAD, LEFT INTO NEWLANDS EXPRESS WAY, TURN RIGHT INTO AN UNNAMED ROAD TO THE QUARRY, ALONG THIS ROAD PASSING THE ROAD TO EMOLWENI CEMETERY, CONTINUE UNTIL THE QUARRY AND RETURN ALONG THE SAME ROUTE TO NEWLANDS EXPRESS WAY, TURN RIGHT INTO NEWLANDS WAY, TURN LEFT INTO CASTLEHILL DRIVE, LEFT INTO HILLDALE DRIVE, RIGHT INTO BRIADALE DRIVE, RIGHT INTO INANDA ROAD (M21).

1.3 FORWARD ROUTE FROM INFORMAL TAXI RANK ON DUKUZA STREET LINDELANI NEAR NEWLANDS EXPRESS WAY (DIRT ROAD), ALONG DUKUZA STREET, INTO VXAMU AVENUE, RIGHT INTO STREET NO 106487, ALONG STREET NO 106487, TURN RIGHT INTO STREET NO 106585, INTO STREET NO 106583, RIGHT INTO INGCEBO DRIVE, LEFT INTO NEWLANDS EXPRESS WAY, RIGHT INTO KHANGELA STREET, ALONG KHANGELA STREET, RIGHT INTO NEWLANDS EXPRESS WAY, LEFT INTO CASTLEHILL DRIVE, LEFT INTO HILLDALE DRIVE, RIGHT INTO BRIADALE DRIVE, RIGHT INTO INANDA ROAD (21). NB ALL THE ROUTES BELOW ORIGINATE FROM THE ABOVE STARTING POINTS.

ALTERNATE BOLITE

1.4. FORWARD ROUTE
INANDA ROAD (M21), INTO INANDA HIGHWAY, BACK INTO INANDA ROAD (M21), INTO SEA COWALAKE ROAD, RIGHT INTO NORTH COAST ROAD, INTO UMGENI ROAD (R102), INTO SOLDIERS WAY TAXIRANK, OR FIELD STREET, LEFT INTO LEOPOLD STREET, RIGHT INTO WARWICK AVENUE, LEFT INTO ETNA LANE PROCEEDING TO WARWICK AVENUE/CANONGATE ROAD TAXI RANK.

1.5 FORWARD MOUTE
INANDA ROAD (M21), INTO INANDA HIGHWAY, BACK INTO INANDA ROAD (M21), RIGHT INTO AN ON RAMP TO THE N2, LEFT INTO NEW UMGENI ROAD
(M19), ALONG M19, RIGHT INTO ALPINE ROAD (M10), INTO BRICKFIELD ROAD, RIGHT INTO RANDLES ROAD, LEFT INTO AN ON RAMP TO THE N3,
EASTBOUND, ALONG THE N3, INTO COMMERCIAL RAO, LEFT INTO FIELD STREET, AND PROCEED TO SOLDIERS WAY TAXI RANK, OR ALONG FIELD
STREET, LEFT INTO LEOPOLD STREET, RIGHT INTO WARWICK AVENUE, LEFT INTO ETNA AND PROCEED TO WARWICK AVENUE/CANONGATE ROAD
TAXI RANK.

INANDA ROAD (21), INTO INANDA HIGHWAY, BACK INTO INANDA ROAD (M21), RIGHT INTO THE ON RAMP TO THE N2, ALONG THE N2, LEFT INTO N3 OFF-RAMP, ALONG THE N3, INTO COMMERCIAL ROAD, LEFT INTO FIELD STREET AND PROCEED TO SOLDIERS WAY, OR ALONG FIELD STREET, LEFT INTO LEOPOLD STREET, RIGHT INTO WARWICK AVENUE, LEFT INTO ETNA LANE AND PROCEED TO WARWICK AVENUE/CANONGATE ROAD TAXI

N.B. ALL THE ROUTES BELOW (ROUTES 1-7) ORIGINATE FROM THE ABOVE ROUTES. A, B OR C.

FORWARD ROUTE 1A

INANDA ROAD (M21), INTO INANDA HIGHWAY, BACK INTO INANDA ROAD (M21) INTO SEA COW LAKE ROAD, RIGHT INTO NORTH COAST ROAD, INTO UMGENI ROAD, INTO SOLDIERS WAY, RIGHT INTO FIELD STREET AND PROCEED TO SOLDIERS WAY TAXI RANK, OR ALONG FIELD STREET, LEFT INTO LEOPOLD STREET, RIGHT INTO WARWICK AVENUE, LEFT INTO ETNA LANE PROCEEDING TO WARWICK AVENUE/CANONGATE ROAD TAXI RANK. A, B

INANDA ROAD (M21) INTO INANDA HIGHWAY, BACK INTO INANDA ROAD (M21), RIGHT INTO AN ON-RAMP TO THE N2, LEFT INTO NEW UMGENI ROAD (M19), ALONG M19, RIGHT INTO ALPINE ROAD (M10), INTO BRICKFIELAD ROAD, RIGHT INTO RANDLES ROAD, LEFT INTO AN ON-RAMPT O THE N3, EASTBOUND, ALONG THE N5, INTO COMMERCIAL ROAD, LEFT INTO FIELD STREET AND PROCEED TO SOLDIERS WAY TAXI RANK, OR ALONG FIELD STREET, LEFT INTO LEOPOLD STREET, RIGHT INTO WARWICK AVENUE, LEFT INTO ETNA LANE PROCEEDING TO WARWICK AVENUE/CANONGATE ROAD TAXI RANK.

HOAD TAXI HAIN.
FORWARD ROUTE 1C
INANDA ROAD (M21) INTO INANDA HIGHWAY, BACK INTO INANDA ROAD (M21), RIGHT INTO AN ON-RAMP TO THE N2, ALONG THE N2, LEFT INTO THE
N3 OFF-RAMP, ALONG THE N3, INTO COMMERCIAL ROAD, LEFT INTO FIELD STREET AND PROCEED TO SOLDIERS WAY, OR. ALONG FIELD STREET,
LEFT INTO LEOPOLD STREET, RIGHT INTO WARWICK AVENUE, LEFT INTO ETNA LANE AND PROCEED TO WARWICK AVENUE/ CANONGATE ROAD TAXI

12.5 2206MK2206U800049193 - LINDELANI TO UMHLANGA ROCKS

FROM LINDELANI TAXI RANK, ALONG THE ROUTES DESCRIBED IN ABOVE, INTO NEWLANDS EXPRESS WAY, LEFT INTO MPANGELE ROAD, ALONG MPANGELE ROAD, LEFT INTO MALANDELA ROAD, ALONG MELA ROAD, RIGHT INTO THE ON-RAMP TO KWAMASHU HIGHWAY (M25), ALONG M25 INTO RIOLD, LEFT INTO RIOALDO ROAD, LEFT INTO BOALDO ROAD, LEFT INTO RIOLDO ROAD, LEFT INTO BOALDO ROAD, LEFT INTO RIOLDO ROAD, LEFT INTO RIOLD ROAD, LEFT INTO RIOLD ROAD, LEFT INTO ROAD, LEFT INTO ROAD, LEFT INTO ROAD, ROA

INTO TANAGER WAY AND PROCEED TO AN APPROVED TAXI HANK ON TANAGER WAY DIRECT AND RETURN ALONG THE SAME ROUTE IN REVERSE ALTERNATE KWAMASHU HIGHWAY (M25), LEFT INTO THE ON-RAMP TO THE NATIONAL ROUTE (N2), ALONG THE N2, LEFT INTO THE OFF-RAMP TO M41, RIGHT INTO M41, ALONG M41, LEFT INTO UMHLANGA ROCKS DRIVE, ALONG UMHLANGA ROCKS DRIVE, ALONG UMHLANGA ROCKS DRIVE, ALONG UMHLANGA ROCKS DRIVE, TURN RIGHT INTO LIGHTHOUSE ROAD, LEFT INTO TANAGER WAY AND PROCEED TO THE APPROVED TAXI RANK ON TANAGER WAY DIRECT AND RETURN ALONG THE SAME ROUTE IN REVERSE.

126 2206MK2206MK00049172 - LINDELANI TO KWAMASHU STATION - TOWN CENTRE.

FROM LINDELANI TAXI RANK ALONG THE ROUTES DETAILED ABOVE WITHIN LINDELANI AREA, INTO NEWLANDS EXPRESS WAY, LEFT INTO MPANGELE ROAD, LEFT INTO MALANDELA ROAD AND PROCEED ALONG MALANDELA ROAD TO KWAMASHU MAIN / MALANDELA ROAD TAXI RANK AT THE TOWN CENTRE DIRECT AND RETURN ALONG THE SAME ROUTE IN REVERSE.

12.7 2206MK2206RK00049180 - LINDELANI TO PINETOWN.

FROM INANDA ROAD (M21), INTO INANDA HIGHWAY, BACK INTO INANDA ROAD (M21), RIGHT INTO THE ON-RAMP TO THE N2, RIGHT INTO UMGENI ROAD (M19), ALONG M19,, TURN RIGHT INTO BLAIR ATHOLL ROAD (M32), INTO SHEPSTONE ROAD (M32), OR LEFT INTO CHELSEA AVENUE. LEFT INTO ESCOM ROAD, RIGHT INTO ST. JOHN'S AVENUE, RIGHT INTO OLD MAIN ROAD, LEFT INTO CROMPTON ROAD, RIGHT INTO HILL STREET AND PROCEED TO THE END POINT DIRECT AND RETURN.

2.2 ALONG THE ABOVE ROUTES, INTO OLD MAIN ROAD, INTO RICHMOND ROAD, RIGHT INTO ALEXANDER ROAD, LEFT INTO ALBERT STREET, RIGHT INTO MALCOLM ROAD, RIGHT INTO CIRCUIT ROAD, INTO KYALAMI ROAD, RIGHT INTO HILLCLIMB ROAD, LEFT INTO TRAFFORD ROAD, RIGHT INTO ALEXANDER ROAD, TO THE END POINT ON ALEXANDER ROAD DIRECT AND RETURN.

12.8 2206MK2206MK00049195 - DURBAN CBD TO LINDELANI

FROM SOLDIERS WAY TAXI RANK, RIGHT INTO FIELD STREET, INTO ALBERT STREET, INTO UMGENI ROAD (R102), INTO NORTH COAST ROAD, LEFT INTO SEA COW LAKE ROAD, INTO INANDA ROAD (21), ALONG INANDA ROAD, INTO INANDA HIGHWAY AND CONTINUE AS PER THE RETURN ROUTES IN 7.1 OR 7.3 ABOVE.



LGKZNG33-2022-NOV

REGION: ALL

12.9 2206MK21004R00049178 - LINDELANI TO DURBAN.

1.1 FROM AN INFORMAL RANK (KWANDLANZI), LINDELANI ON NEW ROAD, ALONG NEW ROAD, LEFT INTO VXAMU AVENUE, OR, (RIGHT INTO DUKUZA STREET, LEFT INTO STREET NO.106604), RIGHT INTO STREET NO.106585, INTO STREET NO.106583, RIGHT INTO STREET NO.106585, INTO STREET NO.106583, RIGHT INTO HORGEBO DRIVE, LEFT INTO NEWLANDS EXPRESS WAY, RIGHT INTO KHANGELA STREET, ALONG KHANGELA STREET, RIGHT INTO NEWLANDS EXPRESS WAY, LEFT INTO CASTLEHILL DRIVE, LEFT INTO HILLDALE DRIVE, RIGHT INTO BRIARDALE DRIVE, RIGHT INTO INÁNDA ROAD (M21).

1.2 FROM AN INFORMAL RANK (KWANDLANZI), LINDELANI ON NEW ROAD, ALONG NEW ROAD, LEFT INTO NEWLANDS EXPRESS WAY, TURN RIGHT INTO AN UNNAMED ROAD TO THE QUARRY, ALONG THIS ROAD PASSING THE ROAD TO EMOLWENI CEMETRY, CONTINUE UNTIL THE QUARRY AND RETURN ALONG THE SAME ROUTE TO NEWLANDS EXPRESS WAY, TURN RIGHT INTO NEWLANDS EXPRESS WAY, LEFT INTO KHANGELA STREET, RIGHT INTO NEWLANDS EXPRESS WAY, LEFT INTO KHANGELA STREET, RIGHT INTO NEWLANDS EXPRESS WAY, LEFT INTO HILLDALE DRIVE, RIGHT INTO BRIARDALE DRIVE, RIGHT INTO INANDA ROAD (M21).

1.3 FROM AN INFORMAL TAXI BANK ON DUKUZA STREET LINDELANI NEAR NEWLANDS EXPRESS WAY (DIRT BOAD), ALONG DUKUZA STREET, INTO

N.B. ALL THE ROUTES BELOW ORIGINATE FROM THE ABOVE STARTING POINTS.

ALTERNATE ROUTE: 1.4 FORWARD ROUTE INANDA ROAD (M21), INTO INANDA HIGHWAY, BACK INTO INANDA ROAD (M21), INTO SEA COW LAKE ROAD, RIGHT INTO NORTH COAST ROAD, INTO UMGENI ROAD (R102), INTO SOLDIERS WAY, RIGHT INTO PINE STREET INTO FIELD STREET AND PROCEED TO SOLDIERS WAY TAXI RANK, OR FIELD STREET, LEFT INTO LEOPOLD STREET, RIGHT INTO WARWICK AVENUE, LEFT INTO ETNA LANE PROCEEDING TO WARWICK AVENUE/CANONGATE ROAD TAXI RANK.

1.5 FROM INANDA ROAD (M21), INTO INANDA HIGHWAY, BACK INTO INANDA ROAD (M21), RIGHT INTO AN ON-RAMP TO THE N2, LEFT INTO NEW UMGENI ROAD (M19), ALONG M19, RIGHT INTO ALPINE ROAD (M10), INTO BRICKFIELD ROAD, RIGHT INTO RANDLES ROAD, LEFT INTO AN ON-RAMP.

12.10 2206MK2206M100049179 - LINDELANI TO POINT

FROM INANDA ROAD (M21), INTO INANDA HIGHWAY, BACK INTO INANDA ROAD (M21), INTO SEA COW LAKE ROAD, RIGHT ITNO NORTH COAST ROAD, INTO UMGENI ROAD, LEFT INTO ARGYLE ROAD, RIGHT INTO BRICKHILL ROAD, INTO POINT ROAD, RIGHT INTO BAY TERRACE, RIGHT INTO STANGER STREET, LEFT INTO ORDINANCE ROAD, LEFT INTO SOLDIERS WAY, RIGHT INTO QUEEN STREET, RIGHT INTO FIELD STREET, AND PROCEED TO SOLDIERS WAY TAXI RANK, OR, LEFT INTO LEOPOLD STREET, RIGHT INTO WARWICK AVENUE, LEFT INTO ETNA LANE AND PROCEED TO WARWICK AVENUE/CANONGATE TAXI RANK.

12.11 2206MK2206S900049181 - LINDELANI TO KWAMASHU STATION -TOWN CENTRE.

ALONG THE ROUTES DETAILED ABOVE WITHIN LINDELANI AREA (A, B OR C), INTO NEWLANDS EXPRESS WAY, LEFT INTO MPANGELE ROAD, LEFT INTO MALANDELA ROAD AND PROCEED ALONG MALANDELA ROAD TO KWAMASHU MAIN / MALANDELA ROAD TAXI RANK AT THE TOWN CENTRE DIRECT AND RETURN ALONG THE SAME ROUTE IN REVERSE.

12.12 2206MK2206U800049183 - LINDELANI TO UMHLANGA ROCKS

> ALONG THE ROUTES DESCRIBED IN (A, B OR C) ABOVE, INTO NEWLANDE EXPRESS WAY, LEFT INTO MPANGELE ROAD, ALONG MPANGELE ROAD, LEFT INTO MALANDELA ROAD, ALONG MALANDELA ROAD, RIGHT INTO THE ON-RAMP TO KWAMASHU HIGHWAY (M25), ALONG M25 INTO R102, LEFT INTO RINALDO ROAD, LEFT INTO UMHLANGA ROCKS DRIVE (M12), INTO LIGHTHOUSE ROAD TO AN APPROVED TAXI RANK ON TANAGER WAY.

FROM KWAMASHU HIGHWAY (M25), LEFT INTO THE ON-RAMP TO THE NATIONAL ROUTE (N2), ALONG THE N2, LEFT INTO THE OFF-RAMP TO M41, RIGHT ITNO M41, ALONG M41, LEFT INTO UMHLANGA ROCKS DRIVE, ALONG UMHLANGA ROCKS DRIVE, ALONG UMHLANGA ROCKS DRIVE, TURN RIGHT INTO LIGHTHOUSE ROAD, LEFT INTO TANAGER WAY AND PROCEED TO THE END POINT ON TANAGER WAY DIRECT AND RETURN ALONG THE SAME ROUTE IN REVERSE.

12.13 2206MK2206SA00049192 - FORWARD ROUTE

ZEODINIZZOGAZIO - I OTIVATA NOCTE 3. LINDELANI TO PHOENIX TAXI RANK FROM LINDELANI TAXI RANK ON DUKUZA STREET, ALONG DUKUZA STREET, INTO VXAMU DRIVE, RIGHT INTO IHOLBHE DRIVE, RIGHT INTO ITHENDELE DRIVE, LEFT INTO NTUZUMA ACCESS ROAD, INTO INDUSTRIAL PARK ROAD, LEFT ONTO PHOENIX HIGHWAY, RIGHT INTO PARTHENON STREET, LEFT AND PROCEED TO PHOENIX TAXI RANK DIRECT AND RETURN ALONG THE SAME ROUTE IN REVERSE.

12.14 21004B2206MK00049186 - DUBBAN METRO TO LINDELANI

7.1. DURBAN TO LINDELANI FROM CANONGATE ROAD / WARWICK AVENUE TAXI RANK.

RIGHT INTO ETNA LANE, LEFT INTO WARWICK AVENUE, RIGHT INTO ALICE STREET, LEFT INTO ALBERT STREET, INTO UMGENI ROAD, ALONG UMGENI ROAD, INTO INANDA NORTH COAST ROAD, LEFT INTO SEA COW LAKE ROAD, INTO INANDA ROAD (M21), INTO INANDA HIGHWAY, LEFT INTO NEWLANDS WEST DRIVE, ALONG NEWLANDS WEST DRIVE, RIGHT INTO CASTLEHILL DRIVE, LEFT INTO NEWLANDS EXPRESS WAY AND PROCEED TO LINDELANI USING EITHER ROUTE 1.1,1.2,OR 1.3 ABOVE IN REVERSE DIRECTION.

7.2 ALTERNATIVELY.

INANDA ROAD (M21), LEFT INTO BRIADALE DRIVE, LEFT INTO HILLDALE DRIVE, RIGHT INTO CASTLEHILL DRIVE, RIGHT INTO NEWLANDS EXPRESS WAY AND PROVED TO LINDELANI USING ANY OF ROUTES 1.1, 1.2 OR 1.3 IN REVERSE.

239J992206MK00049187 - WARWICK AVENUE TO LINDELANI

7.3 FROM CANONGATE ROAD / WARWICK AVENUE TAXI RANK.

RIGHT INTO ETNA LANE, LEFT INTO WARWICK AVENUE, RIGHT INTO ALICE STREET, RIGHT INTO ALICE STREET, RIGHT INTO MARKET ROAD, RIGHT INTO LEOPOLD STREET, INTO CANONGATE ROAD, INTO THE WESTERN FREEWAY (N3), INTO THE ON- RAMP TO THE N2, ALONG THE N2, LEFT INTO THE OFF-RAMP TO INANDA ROAD, LEFT INTO INANDA ROAD (M21, INTO INANDA HIGHWAY, AND PROCEED AS PER THE RETURN ROUTE 7.1 AND ALTENNATURE POLICE 7.2 AROUSE. ALTERNATIVE ROUTE 7.2 ABOVE.



LGKZNG33-2022-NOV

REGION: ALL

| 12.16 | 239J2Q2206MK00049188 - SOLDIERS WAY (DURBAN CBD) TO LINDELANI

FROM SOLDIERS WAY TAXI RANK, RIGHT INTO FIELD STREET, INTO ALBERT STREET, INTO UMGENI ROAD (R102), INTO NORTH COAST ROAD, LEFT INTO SEA COW LAKE ROAD, INTO INANDA ROAD (M21), ALONG INANDA ROAD, INTO INANDA HIGHWAY AND CONTINUE AS PER THE RETURN ROUTES IN 1A OR 1C ABOVE.

ALTERNATIVELY.

FROM SOLDIERS WAY TAXI RANK, RIGHT INTO FIELD STREET, LEFT INTO LEOPOLD STREET, ALONG LEOPOLD STREET, INTO CANONGATE ROAD, INTO THE N3, WESTBOUND, ALONG THE N3, INTO THE ON-RAMP TO THE N2, ALONG THE N2, LEFT INTO INANDA ROAD OFF-RAMP, LEFT INTO INANDA ROAD (M21), INTO INANDA HIGHWAY AND CONTINUE AS PER ANY OF THE ABOVE ROUTES.

12.17 | 2206MK2209WC00049194 - LINDELANI TO ISIPINGO

FROM LINDELANI TAXI RANK, ALONG THE ROUTES WITHIN LINDELANI AS PER 3,4 AND 5 DESCRIBED ABOVE, INTO INANDA ROAD (M21), INTO INANDA HIGHWAY, INTO INANDA ROAD, TURN RIGHT INTO THE N2 ON-RAMP, INTO THE N2, ALONG THE N2, TURN LEFT INTO PROSPECTON/ISIPINGO OFF-RAMP, TURN RIGHT INTO PROSPECTON ROAD (R102), ALONG PROSPECTON ROAD, TURN LEFT INTO OLD SOUTH COAST ROAD AND PROCEED TO THE APPROVED TAXI RANK IN ISIPINGO CENTRAL BUSINESS DISTRICT DIRECT AND RETURN ALONG THE SAME ROUTE IN REVERSE.



LGKZNG33-2022-NOV

REGION: ALL

Application Number: APP0143714

Applicant: MT NXUMALO 3) ID NO. 7409075404083 Association: NOT AVAILABLE

Existing Licence Holder: NOT APPLICABLE 5)

ID NO. NOT APPLICABLE

Type of application: NEW OPERATING LICENCE 7)

Vehicle Type: OTHER 9)

Region: ZULULAND 11)

2) Gazette Number: LGKZNG33-2022-NOV

4) **Applicant Address:** .. O BOX 1851 NONGOMA

Existing Licence Holder Address: NOT APPLICABLE 6)

Operating Licence Number: NOTAVAILABLE 8)

1 X 0 (SEATED) 10)

12.1

KZPRERC2884005 - SCHOLARS AND THEIR PERSONAL EFFECTS:
NXUMALO RESIDENCE, KWADABHASI AREA TO NONGOMA INTERMEDIATE SCHOOL
THE VEHICLE START AT THE NXUMALO RESIDENCE AT KWADABHASI AREA AND TURN LEFT TO JOIN UNNAMED ROAD AND PICK UP 3 LEANERS AT
SIBISI RESIDENCE, PROCEED AND TURN RIGHT TO PICK UP 2 LEANERS AT HLATSHWAYO RESIDENCE THEN PROCEED STRAIGHT AND PICK UP 4
LEARNERS AT MYELASE RESIDENCE THEN PROCEED AND TURN LEFT AND PICK UP 3 LEARNERS AT NDLELA RESIDENCE THEN PROCEED TO JOIN D
18 1 5 AND PROCEED STRAIGHT UNTIL TURNING LEFT TO JOIN P298 THEN PROCEED STRAIGHT AND THEN TURN LEFT TO JOIN R66 THEN PROCEED
STRAIGHT PASS NONGOMA SHOPPING CENTRE PROCEED TO JOIN MAIN ROAD AHEAD, PROCEED THEN REACH NONGOMA INTERMEDIATE SCHOOL
AND DROP OFF ALL THE LEARNERS.
I THEN PARK THE VEHICLE NEXT TO SCHOOL AND WAIT FOR SCHOOL DEPARTURE AND I USE THE SAME ROUTE TO DROP OFF ALL LEANERS AT
THEIR RESPECTIVE HOMES.

THEIR RESPECTIVE HOMES.



LGKZNG33-2022-NOV

REGION: ALL

Application Number: APP0144995

Applicant: MH MCHUNU 3)

ID NO. 7203295407087 Association: ISIPINGO PINETOWN TRANSPORT ASSOCIATION

Existing Licence Holder: NOT APPLICABLE **ID NO.** NOT APPLICABLE 5)

Type of application: NEW OPERATING LICENCE 7)

Vehicle Type: MINIBUS TAXI 9)

Region: NINGIZMU 1 11)

2) Gazette Number: LGKZNG33-2022-NOV

Applicant Address: 4) 1 CHURCHILL ROAD AMANZIMTOTI DURBAN 4126

Existing Licence Holder Address: NOT APPLICABLE 6)

Operating Licence Number: LKNKZN0126950 8)

1 X 9-16 (SEATED) + 0 (STANDING) 10)

12.1

2206RK2206RK00053382 - ISIPINGO TO PINETOWN:

1. FROM TAXI RANK KAJEE STREET, LEFT INTO OLD MAIN ROAD, RIGHT PROSPECTON ROAD / R102, LEFT N2, LEFT N3, TURN LEFT TO SPINE ROAD M32 LEFT TO DROP OFF PASSENGERS AT PAVILLION, BACK AROUND AT PAVILLION, BACK TO SPINE ROAD, LEFT N3, TOWARDS PINETOWN, LEFT M13, RIGHT EDEN ROAD, TURN RIGHT STAPLETON ROAD, LEFT TO JOIN OLD MAIN ROAD, TURN RIGHT ESCOM ROAD (DROP OFF PASSENGERS), TURN LEFT SHEPSTONE ROAD (OFF LOADING), TURN RIGHT CROMPTON STREET, PASS STANELY ROAD, TURN RIGHT OLD MAIN ROAD, TURN LEFT ANDERSON ROAD, TURN LEFT STANFIELD LANE, TURN RIGHT INTO HILL STREET BUS RANK.

12.8



GAZETTE

LGKZNG33-2022-NOV

REGION: ALL

1)	Application Number: APP0145086	2)	Gazette Number: LGKZNG33-2022-NOV
3)	Applicant: GZ NTOMBELA ID NO. 9208150431088 Association: MELMOTH TRANSPORT OWNERS ASSOCIATION	4)	Applicant Address: PO BOX 276 MELMOTH 3835
5)	Existing Licence Holder: RV MHLONGO ID NO. 4805090393081	6)	Existing Licence Holder Address: PO BOX 228 MELMOTH 3835
7)	Type of application: NORMAL TRANSFER	8)	Operating Licence Number: LGKZN0703000782
9)	Vehicle Type: MINIBUS	10)	1 X 14 (SEATED) + 0 (STANDING)
11)	Region: KING CETSHWAYO		
12.1	2100DG2100DG00049025 - MELMOTH TO EMPANGENI FROM MELMOTH TAXI RANK TURN RIGHT TO VICTORIA STREET TURN TURN BACK ALONG BIYELA STREET, THEN TURN RIGHT TO R34 THEN MELMOTH TAXI RANK, RETURN ON THE SAME ROUTE.	LEFT INTO R	34 INTO MAIN ROAD, TURN LEFT IN BIYELA STREET DROP OFF AND KNUTLEN STREET TO EMPANGENI A RANK AND RETURN TO
12.2	2100DG21005H10049026 - MELMOTH TO ESHOWE FROM MELMOTH TAXI RANK TURN RIGHT TO VICTORIA STREET, TURN LEFT TO R66 AND PROCEED RIGHT TO OSBORNE ROAD TO ESHOWE TAXI RANK RETURN ON THE SAME ROUTE.		
12.3	2100DG2100LA10049027 - MELMOTH TO ULUNDI /MAHLABATHINI: FROM MELMOTH TAXI RANK TURN TO VICTORIA STREET, AND TURN RIGHT TO R66 TURN RIGHT TO MNYAMANA ROAD, TURN RIGHT TO UMFOLOZI, TURN LEFT UDLOKO ROAD FOR DROP OFF AND BACK R66 AND PROCEED AND TURN RIGHT TO PRINCE MAGOGO STREET, TO ULUNDI PLAZA TAXI RANK AND RETURN TO MELMOTH TAXI RANK RETURN ON THE SAME ROUTE.		
12.4	2100DG21004R10049030 - MELMOTH TO DURBAN FROM MELMOTH TAXI RANK AND TURN RIGHT TO VICTORIA STREET A ARGYLE ROAD AND LEFT TO UMNGENI ROAD TO LEOPOLD STREET AI TO ALBERT STREET, AND RIGHT TO UMNGENI ROAD INTO CRABBE ST SAME ROUTE. RESTRICTION ROUTE NO 7 "NO PICKING UP OF PASSENGERS ON LEC	ND TURN RIGI REET LEFT IN	HT TO WARWICK AVENUE AND TURN RIGHT TO ALICE STREET AND ITO OSBORNE STREET TAXI RANK DURBAN RETURN ALONG THE
	FROM MELMOTH TAXI RANK TURN RIGHT TO VICTORIA STREET AND TO M74 AND TURN LEFT TO KING SHAKA AND TURN LEFT TO GLEDHO TURN RIGHT TO R74 AND PROCEED AND TURN LEFT TO N2 PROCEED UMNGENI AND TURN RIGHT TO LEOPOLD STREET TO BEREA AND RET	W MILLING RO AND TURN O	DAD FOR DROP OFF.CONTINUE AND TUREN LEFT TO R102AND FF TO M4 TO AGYRLE ROAD AND PROCEED AND TURN LEFT TO
	FROM MELMOTH TAXI RANK TURN RIGHT TO VICTORIA STREET AND TRIGHT TO M74 AND TURN RIGHT M25 TO MALANDELA ROAD TURN LEFAROUND BACK TO MALANDELA ROAD AND PROCEED RO R102 TO UM	T TO JABULA	ROAD TO KWAMASHU MENS HOSTEL DROP AND TURN AND TURN
12.5	2100DG2209QU10049032 - MELMOTH TO MANDENI FROM MELMOTH TAXI RANK TURN RIGHT TO VICTORIA STREET AND 1 P265 AND PROCEED TO ROAD NO 459 TO MANDENI TAXI RANK AND RI		
12.6	2100DG21005H10049028 - MELMOTH TO DENNY DALTON.		
	FROM MELMOTH TAXI RANK TO VICTORIA STREET, AND TURN RIGHT DROP AND RETURN TO MELMOTH RANK, RETURN ON THE SAME ROU		EED TO R34 TURN RIGHT TO P514 DENNY DALTON RANK PICK AND
12.7	2100DG2100NE10049029 - MELMOTH TO NQUTHU FROM MELMOTH TAXI RANK AND RIGHT TO VICTORIA STREET PROCE DROP AND REURN TO MELMOTH TAXI RANK, RETURN ON THE SAME F		N LEFT TO R68 AND PROCEED TO NQUTHU TAXI RANK PICK AND
	1		

2206Y422076I10054630 - MELMOTH TO NONGOMA FROM MELMOTH TAXI RANK TURN RIGHT TO VICTORIA STREET TURN RIGHT AGAIN TO R66/R34 PROCEED AND PROCEED TO ULUNDI 19 TURN TO R66 TO NONGOMA TAXI RANK DIRECT AND RETURN.



LGKZNG33-2022-NOV

1)	Application Number: APP0145135	2)	Gazette Number: LGKZNG33-2022-NOV	
3)	Applicant: CH JIYEZA ID NO. 6802020941087 Association: NHLABANE TAXI ASSOCIATION	4)	Applicant Address: PO BOX 400 RICHARDS BAY 3900	
5)	Existing Licence Holder: M JIYEZA ID NO. 5002275303080	6)	Existing Licence Holder Address: P O BOX 672 RICHARDSBAY 3900	
7)	Type of application: RENEWAL AND DECEASED TRANSFER	8)	Operating Licence Number: LGKZN0703000489	
9)	Vehicle Type: MINIBUS	10)	1 X 15 (SEATED) + 0 (STANDING)	
11)	Region: KING CETSHWAYO			
12.1	2209Q922074410052128 - NHLABANE TO MTUBATUBA	,		
	FROM SOKHULU TAXI RANK INTO ZM 350, TURN RIGHT TO N2 - R102 TO MTUBATUBA TAXI RANK DIRECT AND RETURN.			
12.2	2209Q92207UV10052129 - NHLABANE TO KWAMBONAMBI FROM SOKHULU TAXI RANK INTO ZM 350, CONTINUE WITH ZM 350 AND CROSS N2 R102 TO KWA-MBONAMBI TAXI RANK, DIRECT AND RETURN.			
12.3	2209Q92207W300052130 - NHLABANE TO RICHARDS BAY FROM SOKHULU TAXI RANK INTO ZM350, TURN LEFT TO P515, CONTINUE WITH P515, JOIN WITH D1559, TURN RIGHT INTO RBM ROAD, CONTINUE WITH P515, VIA MEERENSEE, DROP PASSENGERS ONLY, ANGLERS ROD, RIGHT TO JOHN ROSS PARKWAY R34 TO CBD TAXI RANK, RICHARDSBAY, DIRECT AND RETURN.			
12.4	2209Q92207XJ00052131 - NHLABANE TO EMPANGENI FROM SOKHULU TAXI RANK INTO ZM350, LEFT TO P515, RIGHT TO RBM ROAD, VIA MEERENSEE, DROP PASSENGERS ONLY, ANGLERS ROD, CONTINUE WITH R34 TO EMPANGENI, A-RANK, DIRECT AND RETURN.			



LGKZNG33-2022-NOV

	Province of KwaZulu-Natal		REGION: ALL	
1)	Application Number: APP0145272	2)	Gazette Number: LGKZNG33-2022-NOV	
3)	Applicant: SM MTHETHWA ID NO. 6509270304086 Association: NONGOMA TAXI ASSOCIATION	4)	Applicant Address: PO BOX 1851 NONGOMA 3950	
5)	Existing Licence Holder: TA NDLOVU ID NO. 5504070297086	6)	Existing Licence Holder Address: P O BOX 1851 NONGOMA	
			3950	
7)	Type of application: NORMAL TRANSFER	8)	Operating Licence Number: LGKZN0803000682	
9) 11)	Vehicle Type: MINIBUS Region: ZULULAND	10)	1 X 15 (SEATED) + 0 (STANDING)	
12.1	2207612206YH10050369 - FROM NONGOMA TO ULUNDI AND RETURN			
12.2	22076I2206WA10050370 - FROM NONGOMA TO MANDINI AND RETURN			
12.3	22076l22074410050371 - FROM NONGOMA TO MTUBATUBA AND RETUR	RN		
12.4	22076l2207SN10050372 - NONGOMA TO HLABISA			
	FROM NONGOMA TO HLABISA AND RETURN			
12.5	22076l22076l00050374 - CHARTER SERVICE			
	FROM NONGOMA TAXI RANK WITHIN THE PROVINCE OF KZN ONLY. N	O PICKING UF	OR SETTING DOWN OF PASSENGERS EN ROUTE.	
12.6	22076I21004R10050355 - NONGOMA TO DURBAN FROM AN APPROVED NONGOMA TAXI RANK, TURN RIGHT TO NONGOMA MAIN ROAD INTO R66, PROCEED ALONG R66 AND PASS ULUNDI AND MELMOTH (NO DROP OR PICK UP WILL BE MADE). PROCEED INTO R34 AND PASS NDUNDULU AND TURN RIGHT INTO R66 AND PASS ESHOWE. FROM ESHOWE TOWN TURN LEFT TO TOTAL GARAGE (WHICH IS REFRESHMENT AREA. NO DROP OR PICK UP WILL BE MADE). PROCEED ALONG R66 AND PASS GINGINDLOVU (NO DROP OR PICK UP WILL BE MADE), AND PROCEED TO DOKODWENI N2 ON-RAMP TURN RIGHT AND JOIN N2 TOLL ROAD, PASS THROUGH UMVOTI PLAZA AND PASS BALLITO AND TURN INTO RIGHT INTO M4 (DROP MAY BE MADE, NO PICKUPS), AND PROCEED ALONG M4 TO DURBAN INTO ORDINANCE ROAD, TURN LEFT INTO SOLDIERS WAY (DROP OFF AT THE KINGS GATE), TURN RIGHT INTO LEOPOLD ROAD REACHING WARWICK AVENUE, TURN RIGHT AND (DROP CAN BE MADE AT MARKET, NO PICK-UPS. PROCEED TO ALBERT ROAD AND TURN RIGHT TO UMNGENI ROAD, AND EXIT LEFT TO OSBORNE STREET AT THE APPROVED TAXI RANK. OFF LOAD, LOAD AND RETURN ALONG THE FORWARD ROUTE IN REVERSE.			
	ALTERANTIVE ROUTE FROM APPROVED TAXI RANK IN NONGOMA FOLLOW ROUTE AS PER NO.1 ABOVE UP TO BALLITO, PROCEED ALONG N2 TOLL ROAD THROUGH UMVOTI PLAZA AND EXIT TO R102 AT THE GATEWAY MALL TO UMNGENI ROAD, TURN LEFT AND DROP OFF AT THE DURBAN STATION, PROCEED TO LEOPOLD ROAD AND DROP OFF AT KING'S GATE AND PROCEED ALONG AS DETAILED ABOVE. ALTERNATIVE ROUTE			
	FROM APPROVED TAXI RANK IN NONGOMA, PROCEED TO N2 TOLL ROAD, EXITING LEFT INTO N3. PROCEED ALONG N3, EXIT TO M13. DROP-OFF AT ENGEN GARAGE, CROSS OVER TO WARWICK AVENUE, INTO ALICE ROAD (DROP WILL BE MADE AT GREY STREET), PROCEED TO AN APPROVED RANK AT OSBORNE STREET AND RETURN ALONG ROUTE NUMBER 1 ABOVE.			
12.7	22076l2202BQ10050359 - NONGOMA TO NEWCASTLE			
	FROM NONGOMA TAXI RANK, TURN LEFT INTO R618, PROCEED ALONG R618 TO NGOME (DROP ONLY), AND TURN LEFT INTO R69, AND CROSS OVER TO R33 ALONG VRYHEID. PROCEED ALONG R33 AND BLOOD RIVIER T-JUNCTION TURN RIGHT INTO R34 PROCEED ALONG R34 TO UTRECHT (DROP CAN BE MADE ONLY). PROCEED ALONG R34 AND PASS OSIZWENI AND MADDENI (NO DROP ONLY) AND PROCEED TO NEWCASTLE, INTO NEWCASTLE TAXI RANK. OFF LOAD, LOAD AND RETURN ALONG THE FORWARD ROUTE IN REVERSE.			
12.8	22076I2207J510050360 - NONGOMA TO VRYHEID			
	FROM NONGOMA TAXI RANK, TURN LEFT INTO R618, PROCEED ALONG TURN LEFT INTO R69, PROCEED ALONG TO VRYHEID TAXI RANK. OFFI			
12.9	22076122076100050361 - NONGOMA TO PONGOLA			
	FROM NONGOMA TAXI RANK, TURN RIGHT INTO R66, PROCEED ALONG R66 AND PASS MAHLANGASI (DROP CAN BE MADE), AND PROCEED TO MAGUDU ALONG R66, AT THE T JUNCTION TURN LEFT ALONG N2 ROAD, ENTERING TOWN, AND TURN RIGHT TO THE APPROVED TAXI RANK IN PONGOLA. OFF-LOAD, LOAD AND RETURN ALONG FORWARD ROUTE IN REVERSE.			
12.10	22076l22077Z10050362 - NONGOMA TO MKHUZE			
	FROM NONGOMA TAXI RANK, TURN LEFT TO MAIN ROAD AND PROCEED TO THE JUNCTION AND TAKE RIGHT ALONG R618 AT SIPHAMBANWENI, TURN LEFT ALONG P234, AND PASS EKUTHOKOZENI (PICK-UPS IS MADE SUBJECT TO CONDITION 5 BELOW), PROCEED ALONG P234 TO N2 AND CROSS OVER TO N2 TO MKHUZE MAIN ROAD AND TURN LEFT TO APPROVED TAXI RANK AT MKHUZE. OFFLOAD AND LOAD RETURN ALONG THE FORWARD ROUTE IN REVERSE.			
12.11	22076I2207XJ10050363 - NONGOMA TO EMPANGENI			
	FROM NONGOMA TAXI RANK TURN LEFT TO THE MAIN ROAD AT THE JUNCTION TURN RIGHT ALONG R618, AND PASS ALONG BUXEDEN AND HLABISA (NO PICK AND DROP MADE), PROCEED TO MATUBATUBA, AT THE N2 JUNCTION, TURN RIGHT INTO N2 AND PROCEED TO RICHARDS BAY (DROP IS MADE, NO PICK UPS). PROCEED ALONG R34 TO EMPANGENI AND DROP OFF ONLY PASSENGERS AT 'B' RANK AND PROCEED TO 'A' RANK. OFF-LOAD, LOAD AND RETURN ALONG THE FORWARD ROUTE IN REVERSE.			
	ALTERNATIVE ROUTE FROM NONGOMA TAXI RANK, TURN RIGHT ALONG R66 AND PASS ULU WILL BE MADE ONLY. PROCEED ALONG R34 TO NDUNDULU (DROP ON EMPANGENI 'A' RANK AND RETURN ALONG THE FORWARD ROUTE IN	NLY), AND PRO	OR DROP) AND PROCEED TO MELMOTH ALONG R66 AND DROP DCEED ALONG R34 TO EMPANGENI. OFFLOAD AND LOAD AT	



LGKZNG33-2022-NOV

REGION: ALL

| 12.12 | 22076|11008Z10050364 - NONGOMA TO JOHANNESBURG

FROM NONGOMA APPROVED TAXI RANK, TURN LEFT AT JUNCTION, TURN RIGHT INTO R618, PROCEED ALONG R618 INTO R69. PROCEED ALONG R69 AND PASS VRYHEID AND CROSS OVER INTO R33; AT BLOOD RIVIER T JUNCTION TURN RIGHT INTO R34, AND PASS UTRECHT AND NEWCASTLE (NO PICK UP OR DROP WILL BE MADE). AT NEWCASTLE TURN RIGHT INTO N11. PROCEED ALONG N11 TO VOLKRUST (REFRESHMENT POINT) (NO PICK UP PICK), TURN LEFT INTO R23 AND PROCEED TO STANDERTON, HEIDELBERG AND BALFOUR (DROP CAN BE MADE, NO PICKS UPS), AND PROCEED INTO N3 SUBWAY AND TURN RIGHT INTO N3. PROCEED ALONG N3 TO JOHANNESBURG, AND PASS BOKSBURG, VOSLOORUS (NO PICK OR DROP) AND TURN LEFT INTO M2. PROCEED ALONG M2 AND TURN LEFT INTO R1SSIK STREET, INTO WOLMARANS STREET, TURN RIGHT INTO WANDERERS STREET AND TURN LEFT INTO AN APPROVED TAXI RANK. OFFLOAD AND LOAD AND RETURN ALONG THE FORWARD ROUTE IN REVERSE.

12.13 | 22076|22076|00050368 - NONGOMA TO USUTHU

FROM APPROVED TAXI RANK IN NONGOMA TURN LEFT INTO R66, AT ESIGANGENI AREA TURN RIGHT TO D1821 TO PHANGODE, TURN RIGHT INTO D1820 TO USUTHU APPROVED TAXI RANK. OFFLOAD, LOAD AND RETURN ALONG THE FORWARD ROUTE IN REVERSE.



LGKZNG33-2022-NOV

REGION: ALL

Application Number: APP0145345 1)

3) Applicant: WB NXUMALO ID NO. 7810275415086

Association: NONGOMA TAXI ASSOCIATION

Existing Licence Holder: NOT APPLICABLE 5)

ID NO. NOT APPLICABLE

Type of application: NEW OPERATING LICENCE 7)

Vehicle Type: MINIBUS 9)

Region: ZULULAND 11)

Gazette Number: LGKZNG33-2022-NOV 2)

4) Applicant Address: O BOX 1851 NONGOMA

Existing Licence Holder Address: 6) NOT APPLICABLE

8) **Operating Licence Number: NOTAVAILABLE**

1 X 15 (SEATED) + 0 (STANDING) 10)

12.1 22076111008Z10050364 - NONGOMA TO JOHANNESBURG

> FROM NONGOMA APPROVED TAXI RANK, TURN LEFT AT JUNCTION, TURN RIGHT INTO R618, PROCEED ALONG R618 INTO R69. PROCEED ALONG R69 AND PASS VRYHEID AND CROSS OVER INTO R33; AT BLOOD RIVIER T JUNCTION TURN RIGHT INTO R34, AND PASS UTRECHT AND NEWCASTLE (NO PICK UP OR DROP WILL BE MADE). AT NEWCASTLE TURN RIGHT INTO N11. PROCEED ALONG N11 TO VOLKRUST (REFRESHMENT POINT) (NO PICK UP PICK), TURN LEFT INTO R23 AND PROCEED TO STANDERTON, HEIDELBERG AND BALFOUR (DROP CAN BE MADE, NO PICKS UPS), AND PROCEED INTO N3 SUBWAY AND TURN RIGHT INTO N3. PROCEED ALONG N3 TO JOHANNESBURG, AND PASS BOKSBURG, VOSLOORUS (NO PICK OR DROP) AND TURN LEFT INTO M2. PROCEED ALONG M2 AND TURN LEFT INTO M2. PROCEED ALONG M2 AND TURN LEFT INTO M3. PROCEED ALONG M3 TO JOHANNESBURG, AND PASS BOKSBURG, VOSLOORUS (NO PICK OR DROP) AND TURN LEFT INTO M2. PROCEED ALONG M2 AND TURN LEFT INTO M2. PROCEED ALONG M3 TO M3 AND TURN LEFT INTO M3. PROCEED ALONG M3 TO M3. FROM TURN LEFT INTO M3. PROCEED ALONG M3 TO M3. FROM TURN LEFT INTO M3. AND TURN LEFT INTO M4. PROCEED ALONG M4. PROCEED ALO

12.2 22076I1205CN10151387 - NONGOMA TO VOSLOORUS

> FROM NONGOMA TAXI RANK TURN LEFT AT JUNCTION ALONG ROAD R618 PROCEED STRAIGHT ALONG THE MAIN ROAD PASS NGOME BEFORE FROM NONGOMA TAXI RANK TURN LEFT AT JUNCTION ALONG ROAD R618 PROCEED STRAIGHT ALONG THE MAIN ROAD PASS NGOME BEFORE VRYHEID TURN LEFT INTO ROAD R69 AND CROSS OVER R34 REACHING T JUNCTION TAKE LEFT ALONG ROAD R33 TO DUNDEE AT BLOOD RIVER TURN RIGHT INTO ROAD R34 PROCEED STRAIGHT ALONG THE MAIN ROAD PASS UTRECHT (NO PICK UP OR DROP) AND PROCEED TO NEWCASTLE T JUNCTION TURN RIGHT ALONG N11 PROCEED STRAIGHT TO VOLKRUST AS OUR REFREHMENT POINT (NO PASSENGERS WILL BE PICKED UP) AND PROCEED TO ROBOTS TURN LEFT ALONG ROAD R23 TO HEIDELBURG PROCEED STRAIGHT TO BELFOUR (DROP CAN BE MADE AT BELFOUR, NO PICK UPS) ON PROCEEDING JUST BEFORE HEIDELBURG CROSS OVER N3 SUBWAY, DROP CAN BE MADE AT HEILDELBURG IF NO PASSENGERS TO BE DROPPED OFF, TURN RIGHT AND ENTER N3 HIGHWAY TO JOHANNESBURG. AT BOKSBURG VOLKRUST TURN LEFT ALONG BARRY MARIAN STREET AND CROSS OVER TO ROBOTS TO THE APPROVED TAXI RANK AND RETURN WITH A LOAD ALONG THE SAME ROUTE (NO PICK UPS TO BE MADE ON THE WAY BACK).

12.3 22076I1205GJ10151381 - NONGOMA TO JOHANNESBURG

FROM NONGOMA TAXI RANK TURN LEFT AT JUNCTION ALONG ROAD R618 PROCEED STRAIGHT ALONG THE MAIN ROAD PASS NGOME BEFORE VRYHIED TURN LEFT INTO ROAD R69 AND CROSS OVER R34 AND REACH T JUNCTION TAK LEFT ON ROAD R33 TO DUNDEE. AT BLOOD RIVER TURN RIGHT TO ROAD R34 PROCEED STRAIGHT ALONG THE MAIN ROAD PASS UTRECHT (NO PICK OR DROP) AND PROCEED TO NEWCASTLE T JUNCTION TURN RIGHT ALONG N11 PROCEED STRAIGHT TO VOLKRUST AS OUR REFRESTMENT POINT (NO PASSENGERS TO BE PICKED UP) AND PROCEED TO THE ROBOTS TURN LEFT ALONG ROAD R23 TO HEILDELBERG PROCEED STRAIGHT ALONG THE MAIN ROAD PAST BELFOUR (DROP CAN BE MADE AT BELFOUR NO PICK UPS) AND PROCEED BEFORE REACHING HEILDELBERG CROSS OVER N3 SUBWAY AND TURN RIGHT ENTERING N3 HIGHWAY TO JOHANNESBURG PROCEED STRAIGHT ALONG THE MAIN ROAD PASS BOKSBURG REACHING VOSLOORUS (NO PICK OR DROP IS MADE) AND EXIT LEFT ROAD M2 TO THE CITY, WHEN IN TOWN LEFT FROM M2 AND TAKE RISSIK STREET AND TURN RIGHT AT THE ROBOTS TURN RIGHT ALONG WANDERERS STREET AND TURN LEFT TURN LEFT TO THE TAXI CITY AS OUR DESTINATION, LOAD WILL BE TAKEN AND RETURN ALONG THE SAME ROUTE, NO DROP WILL BE MADE UNTIL REACHING NONGOMA MAGISTERIAL DISTRICT.

12.4 22076I21004R10050355 - NONGOMA TO DURBAN

> FROM AN APPROVED NONGOMA TAXI RANK, TURN RIGHT TO NONGOMA MAIN ROAD INTO R66, PROCEED ALONG R66 AND PASS ULUNDI AND FROM AN APPROVED NONGOMA TAXI RANK, TURN RIGHT TO NONGOMA MAIN ROAD INTO R66, PROCEED ALONG R66 AND PASS ULUNDI AND MELMOTH (NO DROP OR PICK UP WILL BE MADE). PROCEED INTO R34 AND PASS NDUNDULU AND TURN RIGHT INTO R66 AND PASS ESHOWE. FROM ESHOWE TOWN TURN LEFT TO TOTAL GARAGE (WHICH IS REFRESHMENT AREA. NO DROP OR PICK UP WILL BE MADE). PROCEED ALONG R66 AND PASS GINGINDLOVU (NO DROP OR PICK UP WILL BE MADE), AND PROCEED TO DOKODWENI N2 ON-RAMP TURN RIGHT AND JOIN N2 TOLL ROAD, PASS THROUGH UMVOTI PLAZA AND PASS BALLITO AND TURN INTO RIGHT INTO M4 (DROP MAY BE MADE, NO PICKUPS), AND PROCEED ALONG M4 TO DURBAN INTO ORDINANCE ROAD, TURN LEFT INTO SOLDIERS WAY (DROP OFF AT THE KINGS GATE), TURN RIGHT INTO LEOPOLD ROAD REACHING WARWICK AVENUE, TURN RIGHT AND (DROP CAN BE MADE AT MARKET, NO PICK-UPS.) PROCEED TO ALBERT ROAD AND TURN RIGHT TO UMNGENI ROAD, AND EXIT LEFT TO OSBORNE STREET AT THE APPROVED TAXI RANK. OFF LOAD, LOAD AND RETURN ALONG THE FORWARD ROUTE IN REVERSE

ALTERANTIVE HOUTE
FROM APPROVED TAXI RANK IN NONGOMA FOLLOW ROUTE AS PER NO.1 ABOVE UP TO BALLITO, PROCEED ALONG N2 TOLL ROAD THROUGH
UMVOTI PLAZA AND EXIT TO R102 AT THE GATEWAY MALL TO UMNGENI ROAD, TURN LEFT AND DROP OFF AT THE DURBAN STATION, PROCEED TO
LEOPOLD ROAD AND DROP OFF AT KING'S GATE AND PROCEED ALONG AS DETAILED ABOVE.

FROM APPROVED TAXI RANK IN NONGOMA, PROCEED TO N2 TOLL ROAD, EXITING LEFT INTO N3. PROCEED ALONG N3, EXIT TO M13. DROP-OFF AT ENGEN GARAGE, CROSS OVER TO WARWICK AVENUE, INTO ALICE ROAD (DROP WILL BE MADE AT GREY STREET), PROCEED TO AN APPROVED RANK AT OSBORNE STREET AND RETURN ALONG ROUTE NUMBER 1 ABOVE.

12.5 22076I21007X10151382 - NONGOMA TO HLABISA

> FROM NONGOMA TAXI RANK TURN (L) TO MAIN ROAD AND TURN (R) ALONG (R618) VIA BUXEDEN TO APPROVED TAXI RANK IN HLABISA (NO PICK OR DROPS SHOULD BE MANDE ALONG THIS ROUTE).

12.6 22076I2202BQ10050359 - NONGOMA TO NEWCASTLE

> FROM NONGOMA TAXI RANK, TURN LEFT INTO R618, PROCEED ALONG R618 TO NGOME (DROP ONLY), AND TURN LEFT INTO R69, AND CROSS OVER TO R33 ALONG VRYHEID. PROCEED ALONG R33 AND BLOOD RIVIER T-JUNCTION TURN RIGHT INTO R34 PROCEED ALONG R34 TO UTRECHT (DROP CAN BE MADE ONLY). PROCEED ALONG R34 AND PASS OSIZWENI AND MADADENI (NO DROP ONLY) AND PROCEED TO NEWCASTLE, INTO NEWCASTLE TAXI RANK. OFF LOAD, LOAD AND RETURN ALONG THE FORWARD ROUTE IN REVERSE

12.7 22076I2206WA10050370 - FROM NONGOMA TO MANDINI AND RETURN

22076I2206YH10050369 - FROM NONGOMA TO ULUNDI AND RETURN 12.8

12.9 22076I2206YH10151386 - NONGOMA TO ULUNDI

FROM THE TAXI RANK, TURN RIGHT TO THE MAIN ROAD AND JOIN R66 AND PROCEED TO ULUNDI, AT THE SECOND ROBOT, TURN LEFT INTO APPROVED TAXI RANK IN ULUNDI WHERE LOAD OFF PASSENGERS WILL BE PICKED UP AT THE RANK IN RETURN (DROP AND PICK UP WILL BE MADE



LGKZNG33-2022-NOV

REGION: ALL

	Province of Nwazuru-Natar
12.10	22076l22074410050371 - FROM NONGOMA TO MTUBATUBA AND RETURN
12.11	22076l22074410151388 - NONGOMA TO MTUBATUBA:
	FROM NONGOMA TAXI RANK TURN LEFT TO MAIN ROAD AND TURN RIGHT ALONG R618 VIA HLABISA, DROP IS MADE (NO PICK-UPS) AND PROCEED ALONG ROAD R618, CROSS OVER N2 TO MTUBATUBA TAXI RANK WHERE OFF-LOADING AND LOADING IS DONE ON RETURN. (NO PICK-UPS SHALL BE MADE ON RETURN)
12.12	22076l22076l00050361 - NONGOMA TO PONGOLA
	FROM NONGOMA TAXI RANK, TURN RIGHT INTO R66, PROCEED ALONG R66 AND PASS MAHLANGASI (DROP CAN BE MADE), AND PROCEED TO MAGUDU ALONG R66, AT THE T JUNCTION TURN LEFT ALONG N2 ROAD, ENTERING TOWN, AND TURN RIGHT TO THE APPROVED TAXI RANK IN PONGOLA. OFF-LOAD, LOAD AND RETURN ALONG FORWARD ROUTE IN REVERSE.
12.13	22076I22076I00050365 - NONGOMA TO UMFOLOZI
	FROM APPROVED TAXI RANK IN NONGOMA, TURN RIGHT INTO R66, PROCEED ALONG R66 AND PASS HOLINYOKA (DROPPING ONLY), TURN LEFT TO L428 TO EZIMPISINI AREA (DROPPING ONLY), AND RETURN TO R66, PROCEEDING ALONG R66 TO DENGE AREA (DROP ONLY), TURN RIGHT INTO D1819 TO KWA-GOMINYA AREA, INTO R618, TURN RIGHT TO NONGOMA TOWN 2 INTO R66 AND PROCEED TO KWA-GOMONDO AREA, TURN LEFT ALONG D1818 AND PROCEED TO KWAMPUNZA AREA AND RETURN TO R66. PROCEED ALONG R66 TO ESIGANGENI AREA AND TURN RIGHT INTO D1821 TO PHANGODE AND RETURN TO R66. PROCEED ALONG R66 TO MFEMFENI AREA, TURN LEFT INTO P703 TO MATHENI AREA AND UKHUKHO AND RETURN TO R66. PROCEED ALONG R66 TO KWA-MUSI AREA AND TO MFOLOZI APPROVED TAXI RANK AND RETURN ALONG THE FORWARD ROUTE IN REVERSE.
12.14	22076I22076I00050366 - NONGOMA TO MAPHOPHOMA
	FROM APPROVE TAXI RANK IN NONGOMA, TURN LEFT INTO MAIN ROAD, INTO ESIKHALENI AREAS TURN LEFT INTO D1810 TO MAPHOPHOMA. TURN LEFT INTO D1855 TO EKUVUKENI AREA AND RETURN BACK INTO D1810. PROCEED ALONG D1810 AND TURN RIGHT INTO D1853 TO SHELEZA AND PASS MPUMALANGA AREA AND RETURN BACK INTO D1810. PROCEED ALONG D1810 AND TURN LEFT INTO D1903 TO DABHAZI AREA AND RETURN BACK INTO D1810. PROCEED ALONG D1810 AND PASS HLABBANYATHI AREA, INTO R618 AND PASS HLABISA AND PROCEED TO MAPHOPHOMA APPROVED TAXI RANK. OFFLOAD, LOAD AND RETURN ALONG THE FORWARD ROUTE IN REVERSE.
12.15	22076l22076l00050367 - NONGOMA TO BUXEDEN
	FROM APPROVED TAXI RANK IN NONGOMA, INTO R618, AT ESIPHAMBANWENI TURN RIGHT INTO D1801 TO ESIKHOKHWANENI, TURN RIGHT INTO R618. AT ODUSHWINI AREA TURN RIGHT INTO D1856 TO ESIDINSINI AND PASS NJAMPELA AREA INTO D1810, TURN RIGHT INTO R66 INTO NONGOMA MAIN ROAD.
	ALTERNATIVE ROUTE FROM APPROVED TAXI RANK IN NONGOMA UP TO R618 PROCEED TO DUSHWINI, TURN LEFT INTO D1857 TO DONGOTHULI AREA, AND RETURN BACK TO R618 AND PROCEED TO ESINKONKONKO AREA, TURN LEFT INTO D2032 TO MTHWADLANA AREA AND RETURN BACK INTO R618 TO BUXEDEN TAXI RANK. OFFLOAD, LOAD AND RETURN ALONG THE FORWARD ROUTE IN REVERSE.
12.16	22076I22076I00050368 - NONGOMA TO USUTHU
	FROM APPROVED TAXI RANK IN NONGOMA TURN LEFT INTO R66, AT ESIGANGENI AREA TURN RIGHT TO D1821 TO PHANGODE, TURN RIGHT INTO D1820 TO USUTHU APPROVED TAXI RANK. OFFLOAD, LOAD AND RETURN ALONG THE FORWARD ROUTE IN REVERSE.
12.17	22076I22076I00050373 - CONDITIONS/RESTRICTIONS
	1. PASSENGERS MAY BE PICKED UP AND/OR SET DOWN ONLY AT DESIGNATED TAXI RANK OR TAXI STOP, WHICH SHALL EXCLUDE BUS STOPS.
	2. ON THE INBOUND TRIP TO DURBAN, VOSLOORUS, NEWCASTLE, LADYSMITH, EMPANGENI, MANDINI AND ULUNDI, NO PASSENGERS MAY BE PICKED UP END ROUTE FROM LEAVING THE MAGISTERIAL OF NONGOMA UNTIL REACHING THE DESTINATION RANK.
	3. ON THE RETURN TRIP TO NONGOMA, NO PASSENGERS MAY BE SET DOWN UNTIL REACHING THE MAGISTERIAL DISTRICT OF NONGOMA.
	4. ENTRY OR RANKING ON PRIVATE PROPERTY IS NOT PERMITTED WITHOUT PERMISSION OF THE LANDLORD, A COPY OF WHICH MUST BE SUPPLIED TO THE BOARD BEFORE ISSUE OPERATING LICENCE.
	5. WITHOUT HAVING ENTERED INTO AN AGREEMENT WITH OTHER OPERATORS ON A COMMON ROUTE, AS CONTEMPLATED BY SECTION 88 (2) (B) OF ACT 22 OF 2000, THE PICKING UP OR SETTING DOWN OF PASSENGERS ON SUCH ROUTE IS NOT PERMITTED. A COPY OF SUCH AGREEMENT MUST BE SUPPLIED TO THE BOARD.
	6. AT RANKS, WHETHER ON -STREET OR OFF-STREET, ONLY THE TAXIS THAT CAN BE ACCOMMODATED IN THE DEMARCATED AREA MAY OCCUPY THE RANK, EXCESS VEHICLES MUST HOLD ELSEWHERE AT DESIGNATED HOLDING AREAS.
	7. RANK PERMITS OR LETTERS OF AUTHORITY MUST BE PRODUCED IN RESPECT OF ALL RANKS IN MUNICIPAL ARREARS, IN PARTICULAR MAJOR TOWNS AND CITIES.
	8. THE ALLOCATION OF ANY ROUTE OR PORTION OF A ROUTE IS SUBJECT TO THE CONDITION THAT IT HAS BEEN APPROVED AND ALLOCATED IN GOOD FAITH AND THAT SUCH ROUTE WILL BE INVALID SHOULD IT TRANSPIRE THAT THE ROUTE OR PORTION THEREOF WILL, OR HAS CAUSED CONFLICT DUE TO IT HAVING BEEN APPROVED BASED ON INCORRECT OR FALSE INFORMATION SUPPLIED TO THE BOARD OR AS A RESULT OF AN ERROR. IN SUCH INSTANCE THE OPERATING LICENCE MUST BE RETURNED TO THE BOARD FOR CORRECTION.
	9. THE VEHICLE MUST BE COVERED BY MOTOR VEHICLE INSURANCE AS WELL AS PERSONAL LIABILITY INSURANCE.
12.18	22076I22076I00151383 - NONGOMA TO MAHHASHINI

FROM LOCAL TAXI RANK IN NONGOMA TURN (R) TO MAIN ROAD AND TAKE (L) ALONG ROAD R618 TO NGOMI AREA, AT NHLOPHENKULU AREA TURN (R) ALONG ROAD R66. AT MSHANELO AREA TURN (L) ON ROAD D1817 TO ESIQOKOLWENI AREA AND RETURN ALONG THE SAME ROUTE TO ROAD TO R618 AND PROCEED TO MAHHASHINI AREA TURN (L) ALONG ROAD D1820 WHERE COMMUNITY RANK IS PASSENGERS WILL BE OFF-LOADED AND PICKED UP BACK TO NONGOMA ALONG THE SAME ROUTE (PICK AND DROP IS MADE ALL THE WAY).



LGKZNG33-2022-NOV

REGION: ALL

22076122076100151385 - NONGOMA TO NJOKWE 12.19

> FROM NONGOMA LOCAL TAXI RANK TURN RIGHT ALONG ROAD R618 TO ESIPHAMBANWENI. TURN LEFT ALONG ROAD P234. AT NGXONGWANE AREA. TURN LEFT ALONG D 1860 TO MADUMA AREA AND REACH ROAD D1859 TURN LEFT VIA KWA-VILANE RETURNING BACK TO ROAD R618 BACK TO NONGOMA TOWN

ALTERNATIVELY, ALONG THE ROAD P234 AT NGOXNGWANE AREA, TURN RIGHT ALONG ROAD D1813 TO ESIBONELO AREA, AND RETURN TO NONGOMA OR TURN LEFT ALONG ROAD D1803 VIA ESIXENI AREA TO NJOKWE COMMUNITY TAXI STOP AND RETURN ALONG THE SAME ROUTE.

ALTERNATIVELY, ALONG THE ROAD P234 AT NGXONGWANE AREA, PROCEED TO NJOKWE AREA WHERE THE TAXI STOP IS. ON RETURN, FROM NJOKWE CLINIC TURN RIGHT ALONG ROAD D1814 VIA SINQANDA, ESHESHI AND JOIN ROAD D1815 FROM SOVANE AREA AND JOIN ROAD P234 TO NONGOMA TOWN.

ALTERNATIVELY, ALONG THE ROAD P234AT KWA-NYAWO AREA, TURN LEFT ALONG ROAD D1815 TO SOVANE AND RETURN ALONG THE SAME ROAD. (PICK AND DROP WILL BE MADE ALL THE WAY).

22076122077Z10050362 - NONGOMA TO MKHUZE 12.20

> FROM NONGOMA TAXI RANK, TURN LEFT TO MAIN ROAD AND PROCEED TO THE JUNCTION AND TAKE RIGHT ALONG R618 AT SIPHAMBANWENI, TURN LEFT ALONG P234, AND PASS EKUTHOKOZENI (PICK-UPS IS MADE SUBJECT TO CONDITION 5 BELOW), PROCEED ALONG P234 TO N2 AND CROSS OVER TO N2 TO MKHUZE MAIN ROAD AND TURN LEFT TO APPROVED TAXI RANK AT MKHUZE. OFFLOAD AND LOAD RETURN ALONG THE FORWARD ROUTE IN REVERSE

12.21 22076I2207J510050360 - NONGOMA TO VRYHEID

FROM NONGOMA TAXI RANK, TURN LEFT INTO R618, PROCEED ALONG R618 TO NGOME (DROP CAN BE MADE ONLY), PROCEED ALONG R618 AND TURN LEFT INTO R69, PROCEED ALONG TO VRYHEID TAXI RANK. OFFLOAD, LOAD AND RETURN ALONG FORWARD ROUTE IN REVERSE.

12.22 22076I2207SN10050372 - NONGOMA TO HLABISA

FROM NONGOMA TO HLABISA AND RETURN

12.23 22076I2207XJ10050363 - NONGOMA TO EMPANGENI

FROM NONGOMA TAXI RANK TURN LEFT TO THE MAIN ROAD AT THE JUNCTION TURN RIGHT ALONG R618, AND PASS ALONG BUXEDEN AND HLABISA (NO PICK AND DROP MADE), PROCEED TO MATUBATUBA, AT THE NZ JUNCTION, TURN RIGHT INTO NZ AND PROCEED TO RICHARDS BAY (DROP IS MADE, NO PICK UPS). PROCEED ALONG R34 TO EMPANGENI AND DROP OFF ONLY PASSENGERS AT 'B' RANK AND PROCEED TO 'A' RANK. OFF-LOAD, LOAD AND RETURN ALONG THE FORWARD ROUTE IN REVERSE.

ALTERNATIVE HOUTE
FROM NONGOMA TAXI RANK, TURN RIGHT ALONG R66 AND PASS ULUNDI (NO PICK OR DROP) AND PROCEED TO MELMOTH ALONG R66 AND DROP
WILL BE MADE ONLY. PROCEED ALONG R34 TO NDUNDULU (DROP ONLY), AND PROCEED ALONG R34 TO EMPANGENI. OFFLOAD AND LOAD AT
EMPANGENI 'A' RANK AND RETURN ALONG THE FORWARD ROUTE IN REVERSE.

12.24 2207612209QU10151384 - NONGOMA TO MANDENI

FROM NONGOMA TAXI RANK TURN (R) JOINING ROAD R66 TO ULUDI, NO PICK-UP. PROCEED TO THE JUNCTION, TURN (L) AND PROCEED TO MELMOTH (DROP CAN BE MADE, NO PICK-UP) AND PROCEED ALONG THE SAME ROAD BUT RETURN TO BE R34 TO NDUNDULE WHERE THE ROAD BECOME R66 AND REACH ESHOWE, (DROP OFF IS MADE NO PICK-UP) AND PROCEED TO GINGINDLOVU AND TURN (R) ALONG RD R102 TO DARNAL. TURN (R) TO ROAD R258 VIA AMATIKULU DROP OFF NO PICK UPS AND PROCEED TO ISITHEBE ON THE SAME ROAD, OFF LOADING IS MADE AND PROCEED TO MANDENI TAXI RANK WHERE PASSENGERS WILL BE PICKED UP IN RETURN TRIP.



LGKZNG33-2022-NOV

	Application Number: ADD0445000	٥١	Constitution CK7NO00 0000 NOV	
1)	Application Number: APP0145388	2)	Gazette Number: LGKZNG33-2022-NOV	
3)	Applicant: SS BIYELA ID NO. 6201130488081 Association: MELMOTH TRANSPORT OWNERS ASSOCIATION	4)	Applicant Address: PO BOX 667 MELMOTH 3835	
5)	Existing Licence Holder: SR BIYELA ID NO. 8601056170084	6)	Existing Licence Holder Address: PO BOX 662 MELMOTH 3835	
7)	Type of application: DECEASED TRANSFER AND NEW OPERATING LICENCE	8)	Operating Licence Number: LGKZN0703000307	
9)	Vehicle Type: MINIBUS	10)	1 X 13 (SEATED) + 0 (STANDING)	
11)	Region: KING CETSHWAYO			
12.1	2206Y421004R10049024 - MELMOTH TO BABANANGO FROM MELMOTH TAXI RANK TO VICTORIA STREET, TURN RIGHT TO R66 LEF ROUTE.	T INTO	R68 TO BABANANGO TAXI RANK, RETURN ALONG THE SAME	
12.2	2100DG2100DG00049025 - MELMOTH TO EMPANGENI FROM MELMOTH TAXI RANK TURN RIGHT TO VICTORIA STREET TURN LEFT TURN BACK ALONG BIYELA STREET, THEN TURN RIGHT TO R34 THEN LEFT MELMOTH TAXI RANK, RETURN ON THE SAME ROUTE.			
12.3	2100DG21005H10049026 - MELMOTH TO ESHOWE FROM MELMOTH TAXI RANK TURN RIGHT TO VICTORIA STREET, TURN LEFT RANK RETURN ON THE SAME ROUTE.	TO R66	AND PROCEED RIGHT TO OSBORNE ROAD TO ESHOWE TAXI	
12.4	2100DG2100L410049027 - MELMOTH TO ULUNDI /MAHLABATHINI: FROM MELMOTH TAXI RANK TURN TO VICTORIA STREET, AND TURN RIGHT TURN LEFT UDLOKO ROAD FOR DROP OFF AND BACK R66 AND PROCEED A RANK AND RETURN TO MELMOTH TAXI RANK RETURN ON THE SAME ROUT!	ND TUR		
12.5	2100DG21004R10049030 - MELMOTH TO DURBAN FROM MELMOTH TAXI RANK AND TURN RIGHT TO VICTORIA STREET AND TI ARGYLE ROAD AND LEFT TO UMNGENI ROAD TO LEOPOLD STREET AND TU TO ALBERT STREET, AND RIGHT TO UMNGENI ROAD INTO CRABBE STREET SAME ROUTE. RESTRICTION ROUTE NO 7 "NO PICKING UP OF PASSENGERS ON LEOPOLD	RN RIGH LEFT IN	IT TO WARWICK AVENUE AND TURN RIGHT TO ALICE STREET AND TO OSBORNE STREET TAXI RANK DURBAN RETURN ALONG THE	
	FROM MELMOTH TAXI RANK TURN RIGHT TO VICTORIA STREET AND TURN MILLING ROAD FOR DROP OFF. CONTINUE AND TURN TO R102 PROCEED AND TURN RIGHT TO M74 AND TURN LEFT TO KING SHAKA AND TURN LEFT TO GLEDHOW MILLING ROAD FOR DROP OFF. CONTINUE AND TURN LEFT TO R102AND TURN RIGHT TO R74 AND PROCEED AND TURN LEFT TO N2 PROCEED AND TURN OFF TO M4 TO AGYRLE ROAD AND PROCEED AND TURN LEFT TO UMNGENI AND TURN RIGHT TO LEOPOLD STREET TO BEREA AND RETURN TO MELMOTH TAXI RANK.			
	FROM MELMOTH TAXI RANK TURN RIGHT TO VICTORIA STREET AND TURN RIGHT TO M74 AND TURN RIGHT M25 TO MALANDELA ROAD TURN LEFT TO AROUND BACK TO MALANDELA ROAD AND PROCEED RO R102 TO UMNGEN	JABULA	ROAD TO KWAMASHU MENS HOSTEL DROP AND TURN AND TURN	
12.6	2100DG2209QU10049032 - MELMOTH TO MANDENI FROM MELMOTH TAXI RANK TURN RIGHT TO VICTORIA STREET AND TURN P265 AND PROCEED TO ROAD NO 459 TO MANDENI TAXI RANK AND RETURI			
12.7	2100DG21005H10049028 - MELMOTH TO DENNY DALTON. FROM MELMOTH TAXI RANK TO VICTORIA STREET, AND TURN RIGHT TO R66 PROCEED TO R34 TURN RIGHT TO P514 DENNY DALTON RANK PICK AND			
12.8	DROP AND RETURN TO MELMOTH RANK, RETURN ON THE SAME ROUTE 2100DG2100NE10049029 - MELMOTH TO NQUTHU FROM MELMOTH TAXI RANK AND RIGHT TO VICTORIA STREET PROCEED AN DROP AND REURN TO MELMOTH TAXI RANK, RETURN ON THE SAME ROUTE		LEFT TO R68 AND PROCEED TO NQUTHU TAXI RANK PICK AND	
12.9	2206Y42206Y400053016 - CHARTER:FROM MELMOTH TAXI ASSOCIATION TO NO PICKING UP OR SETTING DOWN OF PASSENGERS EN ROUTE		WITHIN THE PROVINCE OF KWAZULU-NATAL ONLY.	
12.10	2206Y42206Y400054621 - MELMOTH TO EKUTHULENI FROM MELMOTH TAXI RANK TURN RIGHT TO VICTORIA STREET TURN LEFT KWAMAGWAZA MISSION DIRECT AND RETURN	TO R66	PROCEED TO FONTEIN CAFÉ TURN TO R395 AND PROCEED TO	
12.11	2206Y42100DG00054622 - MELMOTH TO ST MARY'S HOSPITAL / KWAMAGGW FROM MELMOTH TAXI RANK TURN RIGHT TO VICTORIA STREET TURN LEFT DIRECT AND RETURN.			
12.12	2206Y42206Y400054623 - MELMOTH TO EMKHANDLWINI/ DEBE RESERVE FROM MELMOTH TAXI RANK TURN RIGHT TO VICTORIA STREET TURN LEFT TO R66 AND PROCEED VIA NDUNDULU STORE TURN LEFT TO P534 AND PROCEED EMKHANDLINI /DEBE RESERVE VIA UPPER NSELENI STORE DIRECT AND RETURN.			
12.13	2206Y42206Y400054624 - MELMOTH TO IMFULE MISSION: FROM MELMOTH TAXI RANK TURN RIGHT TO VICTORIA STREET TURN RIGH	T TO R6	6, R34 AND PROCEED TO IMFULE MISSION DIRECT AND RETURN.	
12.14	2206Y42206Y400054625 - MELMOTH TO MAKHASANENI: FROM MELMOTH TAXI RANK TURN RIGHT TO VICTORIA STREET TURN LEFT DIRECT AND RETURN	TO R66	PROCEED TURN LEFT TO D477 TO MAKHASANENI /HLABATHINI	
12.15	2206Y42206Y400054626 - MELMOTH TO NJOMELWANA FROM MELMOTH TAXI RANK TURN RIGHT TO VICTORIA STREET TURN LEFT AND NGENANGANI STORE DIRECT AND RETURN.	TO R66/	R34 PROCEED AND TURN RIGHT TO D256 PROCEED TO NDLOVU	
12.16	2206Y42206Y400054627 - MELMOTH TO NDUNDULU/ NKWALINI: FROM MELMOTH TAXI RANK TURN TO VICTORIA STREET TURN TO R66/R34 PROCEED STRAIGHT TO NDUNDULU/ NKWALINI STORES DIRECT AND RETURN.			
12.17	2206Y42206Y400054628 - MELMOTH TO NKWENKWE MISSION / OHAWULE RE FROM MELOTH TAXI RANK TURN RIGHT TO VICTORIA STREET TURN LEFT T TURN RIGHT TO D1577 AND PROCEED ST PAUL'S - NKWENKWE MISSION / O	O R66/R	34 PROCEED AND TURN LEFT TO P534 VIA NDABAZENSANGU AND	



GAZETTE LGKZNG33-2022-NOV

12.18	2206Y42206Y400054629 - MELMOTH TO BHONKOLO NOMPONJWANA FROM MELMOTH TAXI RANK TURN RIGHT TO VICTORIA STREET TURN LEFT TO R66 / P34 PROCEED AND TURN RIGHT TO D256 PROCEED TO NDLOVU AND NGENANGANI STORE DIRECT AND RETURN.
12.19	2206Y422076I10054630 - MELMOTH TO NONGOMA FROM MELMOTH TAXI RANK TURN RIGHT TO VICTORIA STREET TURN RIGHT AGAIN TO R66/R34 PROCEED AND PROCEED TO ULUNDI 19 TURN TO R66 TO NONGOMA TAXI RANK DIRECT AND RETURN.
12.20	2206Y42207EP10054631 - MELMOTH TO NKANDLA.
	FROM MELMOTH TAXI RANK TO VICTORIA STREET PROCEED AND TURN RIGHT TO R66 PROCEED AND TURN LEFT TO R68 PROCEED AND TURN LEFT TO R54 PROCEED AND TURN LEFT TO P50/3 TO NKANDLA TAXI RANK AND RETURN TO MELMOTH TAXI RANK.
12.21	2206Y42207J510054632 - MELMOTH TAXI RANK TO VRYHEID TAXI RANK FROM MELMOTH TAXI RANK TURN RIGHT TO VICTORIA STREET AND TURN RIGHT TO R66 AND PROCEED TO R34 AND TURN RIGHT TO STRECH STREET AND PROCEED TO MASON STREET TO VRYHEID TAXI RANK.
12.22	2206Y42206Y400054636 - MELMOTH TO KWAMAGWAZA FROM MELMOTH TAXI RANK TURN RIGHT TO VICTORIA STREET TURN LEFT TO R66 TURN RIGHT TO ROAD D77 PROCEED TO KWAMAGWAZA MISSION AND TURN LEFT MFANEFILE DIRECT AND RETURN.
12.23	2206Y42206Y400054618 - MELMOTH TO KWA BOYIBOYI FROM MELMOTH TAXI RANK TURN RIGHT TO VICTORIA STREET, TURN LEFT TO R66/34 TURN RIGHT TO D779 KWA BOYIBOYI DIRECT AND RETURN.
12.24	2206Y42206Y400054619 - MELMOTH TO DUBENI FROM MELMOTH TAXI RANK TURN RIGHT TO VICTORIA STREET PROCEED TO FONTAIN CAFÉ TURN TO ROAD D395 AND TURN LEFT TO D255 TO DUBENI AREA DIRECT AND RETURN.
12.25	2206Y42206Y400054620 - MELMOTH TO EMBOMVINI FROM MELMOTH TAXI RANK TURN RIGHT TO VICTORIA STREET TURN LEFT TO R66, TURN RIGHT TO ROAD D779 TO EMBOMVINI DIRECT AND RETURN.
12.26	2206Y42206Y400054635 - MELMOTH TO YANGUYE FROM MELMOTH TAXI RANK TURN RIGHT TO VICTORIA STREET TURN RIGHT TO ROAD D131 PROCEED TO YANGUYE RESERVE, NTOMBOYI STORE DIRECT AND RETURN.



LGKZNG33-2022-NOV

1)	Application Number: APP0145389	2)	Gazette Number: LGKZNG33-2022-NOV	
3)	Applicant: SS BIYELA ID NO. 6201130488081 Association: MELMOTH TRANSPORT OWNERS ASSOCIATION	4)	Applicant Address: PO BOX 667 MELMOTH 3835	
5)	Existing Licence Holder: SR BIYELA ID NO. 8601056170084	6)	Existing Licence Holder Address: PO BOX 662 MELMOTH 3835	
7)	Type of application: DECEASED TRANSFER AND NEW OPERATING LICENCE	8)	Operating Licence Number: LGKZN0703000126	
9)	Vehicle Type: MINIBUS	10)	1 X 15 (SEATED) + 0 (STANDING)	
11)	Region: KING CETSHWAYO			
12.1	2206Y421004R10049024 - MELMOTH TO BABANANGO FROM MELMOTH TAXI RANK TO VICTORIA STREET, TURN RIGHT TO R66 LEFT INTO R68 TO BABANANGO TAXI RANK, RETURN ALONG THE SAME ROUTE.			
12.2	2100DG2100DG00049025 - MELMOTH TO EMPANGENI FROM MELMOTH TAXI RANK TURN RIGHT TO VICTORIA STREET TURN LEFT INTO R34 INTO MAIN ROAD, TURN LEFT IN BIYELA STREET DROP OFF AND TURN BACK ALONG BIYELA STREET, THEN TURN RIGHT TO R34 THEN LEFT ALONG KNUTLEN STREET TO EMPANGENI A RANK AND RETURN TO MELMOTH TAXI RANK. RETURN ON THE SAME ROUTE.			
12.3	2100DG21005H10049026 - MELMOTH TO ESHOWE FROM MELMOTH TAXI RANK TURN RIGHT TO VICTORIA STREET, TURN LEFT TO R66 AND PROCEED RIGHT TO OSBORNE ROAD TO ESHOWE TAXI RANK RETURN ON THE SAME ROUTE.			
12.4	2100DG2100LA10049027 - MELMOTH TO ULUNDI /MAHLABATHINI: FROM MELMOTH TAXI RANK TURN TO VICTORIA STREET, AND TURN RIGHT TO R66 TURN RIGHT TO MNYAMANA ROAD, TURN RIGHT TO UMFOLOZI, TURN LEFT UDLOKO ROAD FOR DROP OFF AND BACK R66 AND PROCEED AND TURN RIGHT TO PRINCE MAGOGO STREET, TO ULUNDI PLAZA TAXI RANK AND RETURN TO MELMOTH TAXI RANK RETURN ON THE SAME ROUTE.			
12.5	2100DG21005H10049028 - MELMOTH TO DENNY DALTON.			
	FROM MELMOTH TAXI RANK TO VICTORIA STREET, AND TURN RIGHT TO R66 PROCEED TO R34 TURN RIGHT TO P514 DENNY DALTON RANK PICK AND DROP AND RETURN TO MELMOTH RANK, RETURN ON THE SAME ROUTE			
12.6	2100DG2100NE10049029 - MELMOTH TO NQUTHU FROM MELMOTH TAXI RANK AND RIGHT TO VICTORIA STREET PROCEED AND TURN LEFT TO R68 AND PROCEED TO NQUTHU TAXI RANK PICK AND DROP AND REURN TO MELMOTH TAXI RANK, RETURN ON THE SAME ROUTE.			



LGKZNG33-2022-NOV

1)	Application	Number:	APP0145421
----	-------------	---------	------------

- 3) Applicant: MV MABASO ID NO. 9009165511082 Association: NOT AVAILABLE
- 5) Existing Licence Holder: NOT APPLICABLE ID NO. NOT APPLICABLE
- 7) Type of application: NEW OPERATING LICENCE
- 9) Vehicle Type: METERED TAXI
- 11) Region: ZULULAND

- 2) Gazette Number: LGKZNG33-2022-NOV
- 4) Applicant Address: PO BOX 505 ULUNDI
- 6) Existing Licence Holder Address: NOT APPLICABLE
- 8) Operating Licence Number: NOTAVAILABLE
- 10) 1 X 0-8 (SEATED) + 0 (STANDING)
- 12.1 KZPRERC2755282 FROM ULUNDI PLAZA TO VARIOUS DESTINATION POINTS WITHIN A FIFTY (50) KILOMETERS RADIUS AND RETURN.



LGKZNG33-2022-NOV

REGION: ALL

1)	Application	Number:	APP0145423
----	-------------	---------	------------

Applicant: BR MASANGO ID NO. 8709065795088 Association: NOT AVAILABLE 3)

Existing Licence Holder: NOT APPLICABLE **ID NO.** NOT APPLICABLE 5)

Type of application: NEW OPERATING LICENCE 7)

Vehicle Type: METERED TAXI 9)

Region: ZULULAND 11)

Gazette Number: LGKZNG33-2022-NOV 2)

Applicant Address: PO BOX 1067 ULUNDI 4)

Existing Licence Holder Address: NOT APPLICABLE 6)

Operating Licence Number: NOTAVAILABLE 8)

1 X 0-8 (SEATED) + 0 (STANDING) 10)

KZPRERC2755282 - FROM ULUNDI PLAZA TO VARIOUS DESTINATION POINTS WITHIN A FIFTY (50) KILOMETERS RADIUS AND RETURN. 12.1



LGKZNG33-2022-NOV

1)	Application Number: APP0145425	2)	Gazette Number: LGKZNG33-2022-NOV
3)	Applicant: SP MDLULI ID NO. 8608275930081 Association: RICHARDS BAY TAXI ASSOCIATION	4)	Applicant Address: PO BOX 1893 RICHARDS BAY 3900
5)	Existing Licence Holder: TH MDLULI ID NO. 4806265629085	6)	Existing Licence Holder Address: K1650 MABHENGWANE ROAD KWAMASHU 4359
7)	Type of application: NORMAL TRANSFER	8)	Operating Licence Number: LGKZN0703000653
9)	Vehicle Type: MINIBUS	10)	1 X 15 (SEATED) + 0 (STANDING)
11)	Region: KING CETSHWAYO		
12.1	2207W32207W000051543 - RICHARDS BAY TO BRACKENHAM FROM RICHARDSBAY TAXI RANK, JOIN WEST CENTRAL ARTERIAL, PROCEED TO THE LEFT, JOINING R34, ENTERING VELDENVLEI, PASS VERBAN, OFFLOAD PASSENGERS, PASSING WILDENWEIDE, USING ANTELOPE ALLEY, OFFLOAD PASSENGERS, ENTER BRACKENHAM, VIA FIBROS, OFFLOAD AND LOAD PASSENGERS THEN BACK TO THE RICHARDSBAY TAXI RANK.		
12.2	2207W32207XJ00051536 - RICHARDSBAY TO EMPANGENI FROM RICHARDSBAY TAXI RANK, ENTERING WEST CENTRAL ARTERIAL, PROCEEDING TO THE JOHN ROSS PARKWAY UNTIL TURNING ON THE LEFT OF THE ROBOT USING TURNER ROAD UNTIL ENTERING EMPANGENI STATION TAXI RANK, OFFLOAD AND LOAD PASSENGERS, TAKE UP TURNER ROAD, GOING TO EMPANGENI A RANK USING R34 IF GOING TO THE RANK AT OK BAZAAR AND LOAD, THEN GO BACK TO THE RICHARDSBAY RANK.		
12.3	2207W32206LS10051537 - RICHARDSBAY TO DURBAN FROM RICHARDSBAY RANK JOIN WEST ARTERIAL, PROCEED WITH THE SAME ROAD TO JOHN ROSS PARKWAY, JOIN IT ON THE RIGHT SIDE, STRAIGHT, TURN LEFT, AT THE ROBOT ENTER N2, PROCEED ALONG N2 AND PASS BALLITO, PROCEED TO DURBAN, TURN LEFT TO UMNGENI ROAD AND PROCEED TO DURBAN STATION RANK, OFFLOAD PASSENGERS AND RETURN TO RICHARDSBAY.		
12.4	2207W32206YH10051538 - RICHARDSBAY TO NONGOMA VIA ULUNDI FROM RICHARDSBAY RANK JOINING WEST CENTRAL ARTERIAL, CARRY ON WITH THE SAME ROAD, JOINING JOHN ROSS PARKWAY, PROCEED UNTIL JOINING WITH R34, JOIN R66 AT NDUNDULU MOUNTAIN, TURN RIGHT AT R66, PROCEED STRAIGHT UNTIL REACHING ULUNDI TURN OFF, STRAIGHT UNTIL REACHING MASHONA TURN-OFF, ARRIVING AT NONGOMA TOWN / VILLAGE, OFFLOAD AND LOAD PASSENGERS, RETURN TO RICHARDSBAY RANK.		
12.5	2207W322074410051539 - RICHARDSBAY TO MTUBATUBA FROM RICHARDSBAY RANK ENTERING AT WEST CENTRAL ARTERIAL, TAKE R34, JOINING N2, STRAIGHT TO MTUBA, PASS KWAMBONAMBI TURN OFF, CARRY ON WITH N2, TURNING TO R618 TO R618 TO MTUBATUBA TAXI RANK OFF LOAD, LOAD AND RETURN ALONG THE FORWARD ROUTE IN REVERSE.		
12.6	2207W322077Z10051540 - RICHARDS BAY TO MKUZE FROM RICHARDSBAY RANK ENTERING WEST CENTRAL ARTERIAL, TURNING LEFT MR2-31, STRAIGHT UNTIL TURNING TO THE RIGHT HAND SIDE, ENTERING N2, PROCEED STRAIGHT TO MKUZE TAXI RANK OFF LOAD, LOAD AND RETURN ALONG THE FORWARD ROUTE IN REVERSE.		
12.7	2207W32207W200051541 - RICHARDS BAY TO MEERENSEE FROM RICHARDSBAY RANK, ENTER WEST CENTRAL ARTERIAL, TURN RIGHT, TAKE NORTH CENTRAL ATERIAL, PROCEED UNTIL TURNING LEFT ON THE JOHN ROSS PARKWAY, PROCEED WITH THE SAME ROAD, PASS SMALLROADS, E.G. BAYVIEW, BOULEVARD ENTERING THE BEACH, THEN ENTER MEERENSEE SUBURB, PASS ROAD LIKE PIENKIE POOL, CRAYFISH CREEK, KREWELKRING, MEDWAY ROAD TO THE HARBOUR, ENTERING MEERENSEE STOP & RETURN		



LGKZNG33-2022-NOV

REGION: ALL

Application Number: APP0145499

3) Applicant: MP SHIBASE ID NO. 8306055915089

Association: FYNNLAND TAXI OWNERS ASSOCIATION

Existing Licence Holder: NM NCUBE 5)

ID NO. 8705160743080

Type of application: NORMAL TRANSFER 7)

Vehicle Type: MINIBUS 9)

Region: DURBAN CENTRAL 11)

Gazette Number: LGKZNG33-2022-NOV 2)

4) **Applicant Address:** JÄCOBS MENS HOSTEL ROOM 41 BLOCK D JACOBS **DURBAN**

Existing Licence Holder Address: 6)

28 PEHAM RD WOODLANDS 4004

4052

Operating Licence Number: LGKZN1303001234 8)

1 X 14 (SEATED) + 0 (STANDING) 10)

12.1

2206KJ21004R00053086 - FYNNLANDS TO DURBAN METRO

1. FROM WARWICK AVENUE RANK 105 RIGHT INTO LINK ROAD, MARKET ROAD TO WILLIAMS ROAD, LEFT INTO MOORE ROAD INTO THE ON RAMP, M4
INKOSI LUTHULI FREEWAY, LEFT TO EDWIN SWALES DRIVE RIGHT TO DOON ROAD, AND THEN LEFT TO BRIGHTON ROAD, RIGHT TO WADE ROAD,
LEFT TO PARSONS ROAD, LEFT TO TARA ROAD, LEFT TO GRAYS INN ROAD, RIGHT TO BRIGHTON ROAD, LEFT TO OLD MISSION ROAD, RIGHT TO
BLUFF ROAD, RIGHT TO LIGHTHOUSE ROAD, LEFT TO ISLANDVIEW ROAD, END TO ISLANDVIEW CIRCLE.

RETURN

THEN RIGHT TO TURNERS STREET INTO BLUFF ROAD, LEFT TO DONEGAL ROAD, RIGHT TO LIGHTHOUSE ROAD, LEFT TO BLUFF ROAD, LEFT TO OLD MISSION ROAD, RIGHT TO BRIGHTON ROAD, LEFT TO ETITRICK ROAD, LEFT TO POSTLOOPER ROAD, LEFT TO GRAYS INN ROAD, LEFT TO BRIGHTON ROAD, LEFT TO BLUFF ROAD, RIGHT TO SOUTH COAST ROAD, POOP FOR PASSENGERS AT RANK 93 IN CLAIRWOOD, RIGHT TO SOUTH COAST ROAD, LEFT TO EDWINSWALES DRIVE, RIGHT TO SARNIA ROAD, JOINING UMBILO ROAD, RIGHT TO BEREA ROAD LEFT TO WARWICK AVENUE INTO TAXI

12.2 2206KJ21004B00053085 - FYNNLANDS TO DURBAN METRO

2206KJ21004R00053085 - FYNNLANDS TO DURBAN METRO
WARWICK AVENUE RANK 105, RIGHT INTO LINK ROAD, INTO MARKET ROAD, RIGHT TO WILLIAMS ROAD, LEFT INTO MOORE ROAD, JOINING M4 INKOSI
LUTHULI FREEWAY, LEFT TO EDWINSWALES DRIVE RIGHT TO DOONE ROAD, AND THEN INTO BRIGHTON ROAD, RIGHT TO WADE ROAD, LEFT TO
PARSONS ROAD, LEFT TO TARA ROAD, LEFT TO GRAYS INN ROAD, RIGHT TO BRIGHTON ROAD, LEFT TO OLD MISSION ROAD, RIGHT TO BLUFF ROAD,
RIGHT TO LIGHT HOUSE ROAD, LEFT TO ISLANDVIEW ROAD, END OF ISLANDVIEW CIRCLE TURN BACK, THEN RIGHT TO TURNERS STREETINTO
BLUFF ROAD, LEFT TO DONEGAL ROAD, RIGHT TO LIGHT HOUSE ROAD LEFT TO BLUFF ROAD, LEFT TO OLD MISSION ROAD, RIGHT TO BRIGHTON
ROAD, LEFT TO ETTRICK ROAD, LEFT TO POSTLOOPER ROAD, LEFT TO GREYS INN ROAD, LEFT TO BRIGHTON ROAD, RIGHT TO DOON ROAD RIGHT
TO BLUFF ROAD, LEFT TO EDWINSWALES DRIVE (WEST) THEN LEFT TO BECREATION ROAD PROCEEDING ONTO M4 INKOSI LUTHULI FREEWAY THEN
OFF RAMP TO VICTORIA EMBANKMENT LEADING INTO WINDER STREET, RIGHT INTO POINT ROAD LEFT TO SHEPSTONE ROAD LEFT TO SMITH
STREET, RIGHT TO WARWICK AVENUE RANK 105.

12.3

2206KJ21004R00053087 - FYNNLANDS TO DURBAN METRO
FROM WARWICK AVENUE RANK 105 RIGHT INTO LINK ROAD, RIGHT INTO MARKET ROAD, RIGHT TO WILLIAMS ROAD, LEFT INTO MOORE ROAD,
JOINING M4 INKOSI LUTHULI FREEWAY, LEFT TO EDWINSWALES DRIVE, RIGHT TO DOON ROAD, AND THEN INTO BRIGHTON ROAD, RIGHT TO WADE
ROAD LEFT TO PARSONS ROAD, RIGHT TO TARA ROAD, LEFT TO OSLEN ROAD, RIGHT TO KINGSLEY ROAD, LEFT TO HIGHBURY ROAD, INTO ROBERT
PLACE, LEFT TO MARINE DRIVE PROCEEDING TO LIGHTHOUSE ROAD, LEFT TO BLUFF ROAD, LEFT TO OLD MISSION ROAD, RIGHT TO BRIGHTON
ROAD, LEFT TO ETTRICK ROAD, LEFT TO POSTLOOPER ROAD, LEFT TO GREYS INN ROAD, LEFT TO BRIGHTON ROAD RIGHT
TO BLUFF ROAD, LEFT TO EDWIN SWALES DRIVE (WEST) THEN LEFT TO GREYS INN ROAD, LEFT TO BRIGHTON ROAD RIGHT
TO BLUFF ROAD, LEFT TO EDWIN SWALES DRIVE (WEST) THEN LEFT TO BECREATION ROAD PROCEEDING ONTO ME INKOSI LUTHULI FREEWAY THEN
OFF RAMP TO VICTORIA EMBANKMENT LEADING INTO WINDER STREET, RIGHT INTO POINT ROAD LEFT TO SHEPSTONE ROAD LEFT TO SMITH
STREET, RIGHT TO WARWICK AVENUE RANK 105.

2206KJ2206LS00053089 - FYNNLANDS TO DURBAN FROM HOLDING AREA ON ISLAND VIEW ROAD LEFT TO TURNER STREET, PROCEED TO IRAN ROAD, LEFT TO BAYHEAD ROAD, RIGHT TO SOUTH COAST ROAD PROCEEDING TO MAYDON ROAD, LEFT INTO MOORE ROAD, RIGHT TO WARWICK AVÉNUE AND PROCEED TO WARWICK AVENUE TAXI



LGKZNG33-2022-NOV

REGION: ALL

1) Application Number: APPO	1145511
-----------------------------	---------

Applicant: M CHINAPOYAAR ID NO. 7807195131082
Association: NOT AVAILABLE 3)

Existing Licence Holder: NOT APPLICABLE **ID NO.** NOT APPLICABLE 5)

Type of application: NEW OPERATING LICENCE 7)

Vehicle Type: METERED TAXI 9)

12.1

Region: ETHEKWENI AND ILEMBE 11)

Gazette Number: LGKZNG33-2022-NOV 2)

Applicant Address: 4) 68 WYVALE PLACE RYDALVALE PHOENIX 4068

Existing Licence Holder Address: NOT APPLICABLE 6)

Operating Licence Number: 1285201 8)

1 X 0-8 (SEATED) + 0 (STANDING) 10)

KZPRERC2891208 - FROM RANK 36 PRINCE EDWARD STREET DURBAN TO 50 KILOMETRES RADIUS AND RETURN.



LGKZNG33-2022-NOV

REGION: ALL

Gazette Number: LGKZNG33-2022-NOV

Existing Licence Holder Address: NOT APPLICABLE

) Application Number: APP0145616

3) Applicant: NS NGUBO ID NO. 7808120768089

ID NO. 7808120768089
Association: DUKUDUKU TAXI ASSOCIATION

5) Existing Licence Holder: NOT APPLICABLE

ID NO. NOT APPLICABLE

7) Type of application: NEW OPERATING LICENCE

9) Vehicle Type: MINIBUS

12.1

11) Region: UMKHANYAKUDE

ATING LICENCE 8) Operating Licence Number: LGKZN0603000270

10) 1 X 13 (SEATED) + 0 (STANDING)

Applicant Address:

P O BOX 9684 ST LUCIA

22074H22074400051951 - DUKUDUKU TO MTUBATUBA

FROM KWANKUZI PICK UP AND DROP OFF AT KWANKUNZI, KWAMTHEMBU, KHIPHINKUNZI SCHOOL KWAGAZU, KWATHEMBA AND TURN LEFT INTO R618, NTOKOZWENI, GAWUZA, B86, E22, ENYAMAZANENI, MGQWABAGQWABENI, E19, CHECKERS, ECROSINI, NATAL TIMBER, SAFCOL, 121, KWALAHLUMLENZE, NORDALE THEN INTO MTUBATUBA TAXI RANK AND RETURN ALONG THE FORWARD ROUTE IN REVERSE

2)

4)

6)

12.2 22074H22074H00051949 - DUKUDUKU TO ST LUCIA

DEPART FROM DUKUDUKU NORTH (KHULA VILLAGE) PICK UP AND DROP OFF AT KWANTOMBELA, KWAMSIMANGO, KWAHLUMIZINGWE, KWADUBE, KWAXABA, EDIBHENI, KWANKOSI, KWAMBOKAZI, KWASANGWENI, KWANGCULAZA, KWANTULI, AND KWAMKHWEBEZI. TURN LEFT INTO R618. DROP OFF AND PICK-UP AT KWAMKHWANAZI, WHITE CITY, NDONYANA, KWANDABA, KWASITHOLE, EPOWER, THAWULENI TO ST. LUCIA TAXI RANK AND RETURN THE FORWARD ROUTE IN REVERSE.

12.3 22074H22074H00051950 - DUKUDUKU TO MONZI

DEPART FROM DUKUDUKU NORTH (KHULA VILLAGE) PICK UP AND DROP OFF AT KWANTOMBELA, KWAMSIMANGO, KWAHLUMIZINGWE, KWADUBE, KWAXABA, EDIBHENI, KWANKOSI, KWAMBOKAZI, KWASANGWENI, KWANGCULAZA, KWANTULI, KWAMKHWEBEZI. TURN LEFT INTO R618 THEN INTO KHAYELISHA, NTOKOZWENI, GAWUZA, B86,22, EZINYAMENI, EMAGWABABENI, E19, CHECKERS, MONZI CLINIC, FROM CLINIC TO DUKUDUKU, RE-SETTLEMENT AND BACK TO MONZI ROAD, TURN LEFT AT ESLANGENI AND RETURN THE FORWARD ROUTE IN REVERSE.



LGKZNG33-2022-NOV

1)	Application Number: APP0145628	2)	Gazette Number: LGKZNG33-2022-NOV		
3)	Applicant: MZ DLAMINI	4)	Applicant Address:		
	ID NO. 8808295690083 Association: NONGOMA TAXI ASSOCIATION		PO BOX 1851 NONGOMA		
	ASSOCIATION. NONGOIVIA TAXI ASSOCIATION		3950		
5)	Existing Licence Holder: BS NKOSI	6)	Existing Licence Holder Address:		
	ID NO. 7206195382086		P.O. BOX 1774 NONGOMA		
			3950		
7)	Type of application: NORMAL TRANSFER	8)	Operating Licence Number: LGKZN0803001481		
9)	Vehicle Type: MINIBUS	10)	1 X 15 (SEATED) + 0 (STANDING)		
11)	Region: ZULULAND				
12.1	22076l2206WA10050370 - FROM NONGOMA TO MANDINI AND RETURN				
12.2	22076l2207SN10050372 - NONGOMA TO HLABISA				
	FROM NONGOMA TO HLABISA AND RETURN				
12.3	22076I22076I00151383 - NONGOMA TO MAHHASHINI				
	FROM LOCAL TAXI RANK IN NONGOMA TURN (R) TO MAIN ROAD AND TAKE (L) ALONG ROAD R618 TO NGOMI AREA, AT NHLOPHENKULU AREA TURN (R) ALONG ROAD R66. AT MSHANELO AREA TURN (L) ON ROAD D1817 TO ESIQOKOLWENI AREA AND RETURN ALONG THE SAME ROUTE TO ROAD TO R618 AND PROCEED TO MAHHASHINI AREA TURN (L) ALONG ROAD D1820 WHERE COMMUNITY RANK IS PASSENGERS WILL BE OFF-LOADED AND				
	PICKED UP BACK TO NONGOMA ALONG THE SAME ROUTE (PICK AND DROP IS MADE ALL THE WAY).				
12.4	22076I2209QU10151384 - NONGOMA TO MANDENI				
	FROM NONGOMA TAXI RANK TURN (R) JOINING ROAD R66 TO ULUDI, NO PICK-UP. PROCEED TO THE JUNCTION, TURN (L) AND PROCEED TO MELMOTH (DROP CAN BE MADE. NO PICK-UP) AND PROCEED ALONG THE SAME ROAD BUT RETURN TO BE R34 TO NDUNDULE WHERE THE ROAD				
	BECOME Rô6 AND REACH ESHOWE, (DROP OFF IS MADE NO PICK-UP) AND PROCEED TO GINGINDLOVU AND TURN (R) ALONG RD R102 TO DARNAL.				
	TURN (R) TO ROAD R258 VIA AMATIKULU DROP OFF NO PICK UPS AND PROCEED TO ISITHEBE ON THE SAME ROAD, OFF LOADING IS MADE AND PROCEED TO MANDENI TAXI RANK WHERE PASSENGERS WILL BE PICKED UP IN RETURN TRIP.				
12.5	22074422074400146170 - MONZI TO MTUBATUBA				
	FROM APPROVED TAXI RANK MONZI ON ROAD P397 TO APPROVED TAXI RANAND JOIN ROAD P237AND TURN LEFT VIA PINE CAM SAFCOL, 121 BATTALIO				
12.6	22076l21007X10151382 - NONGOMA TO HLABISA	,			
	FROM NONGOMA TAXI RANK TURN (L) TO MAIN ROAD AND TURN (R) ALONG DROPS SHOULD BE MANDE ALONG THIS ROUTE).	G (R618)	VIA BUXEDEN TO APPROVED TAXI RANK IN HLABISA (NO PICK OR		
12.7	22076I22076I00151385 - NONGOMA TO NJOKWE				
	FROM NONGOMA LOCAL TAXI RANK TURN RIGHT ALONG ROAD R618 TO ES TURN LEFT ALONG D 1860 TO MADUMA AREA AND REACH ROAD D1859 TUF NONGOMA TOWN.				
	ALTERNATIVELY, ALONG THE ROAD P234 AT NGOXNGWANE AREA, TURN F NONGOMA OR TURN LEFT ALONG ROAD D1803 VIA ESIXENI AREA TO NJOK				
	ALTERNATIVELY, ALONG THE ROAD P234 AT NGXONGWANE AREA, PROCEED TO NJOKWE AREA WHERE THE TAXI STOP IS. ON RETURN, FROM NJOKWE CLINIC TURN RIGHT ALONG ROAD D1814 VIA SINQANDA, ESHESHI AND JOIN ROAD D1815 FROM SOVANE AREA AND JOIN ROAD P234 TO NONGOMA TOWN.				
	ALTERNATIVELY, ALONG THE ROAD P234AT KWA-NYAWO AREA, TURN LEF (PICK AND DROP WILL BE MADE ALL THE WAY).	T ALONG	ROAD D1815 TO SOVANE AND RETURN ALONG THE SAME ROAD.		
12.8	22076l2206YH10151386 - NONGOMA TO ULUNDI.				
	FROM THE TAXI RANK, TURN RIGHT TO THE MAIN ROAD AND JOIN R66 AND APPROVED TAXI RANK IN ULUNDI WHERE LOAD OFF PASSENGERS WILL BE ALONG THE ROUTE).	PROCEI PICKED	ED TO ULUNDI, AT THE SECOND ROBOT, TURN LEFT INTO UP AT THE RANK IN RETURN (DROP AND PICK UP WILL BE MADE		
12.9	22076l22074410151388 - NONGOMA TO MTUBATUBA:				
	FROM NONGOMA TAXI RANK TURN LEFT TO MAIN ROAD AND TURN RIGHT ALONG ROAD R618, CROSS OVER N2 TO MTUBATUBA TAXI RANK WHERE O MADE ON RETURN)				
12.10	22076l2202BQ10050359 - NONGOMA TO NEWCASTLE				
	FROM NONGOMA TAXI RANK, TURN LEFT INTO R618, PROCEED ALONG R61 TO R33 ALONG VRYHEID. PROCEED ALONG R33 AND BLOOD RIVIER T-JUN CAN BE MADE ONLY). PROCEED ALONG R34 AND PASS OSIZWENI AND MAD NEWCASTLE TAXI RANK. OFF LOAD, LOAD AND RETURN ALONG THE FORW	CTION TO DADENI (I	JRN RIGHT INTO R34 PROCEED ALONG R34 TO UTRECHT (DROP NO DROP ONLY) AND PROCEED TO NEWCASTLE, INTO		
12.11	22076l2207J510050360 - NONGOMA TO VRYHEID				
	FROM NONGOMA TAXI RANK, TURN LEFT INTO R618, PROCEED ALONG R61 TURN LEFT INTO R69, PROCEED ALONG TO VRYHEID TAXI RANK. OFFLOAD				
12.12	22076l22076l00050361 - NONGOMA TO PONGOLA				
	FROM NONGOMA TAXI RANK, TURN RIGHT INTO R66, PROCEED ALONG R66 MAGUDU ALONG R66, AT THE T JUNCTION TURN LEFT ALONG N2 ROAD, EN PONGOLA. OFF-LOAD, LOAD AND RETURN ALONG FORWARD ROUTE IN REV	TERING			



LGKZNG33-2022-NOV

REGION: ALL

12.13 | 22076|22077Z10050362 - NONGOMA TO MKHUZE

FROM NONGOMA TAXI RANK, TURN LEFT TO MAIN ROAD AND PROCEED TO THE JUNCTION AND TAKE RIGHT ALONG R618 AT SIPHAMBANWENI, TURN LEFT ALONG P234, AND PASS EKUTHOKOZENI (PICK-UPS IS MADE SUBJECT TO CONDITION 5 BELOW), PROCEED ALONG P234 TO N2 AND CROSS OVER TO N2 TO MKHUZE MAIN ROAD AND TURN LEFT TO APPROVED TAXI RANK AT MKHUZE. OFFLOAD AND LOAD RETURN ALONG THE FORWARD ROUTE IN REVERSE.

12.14 22076I2207XJ10050363 - NONGOMA TO EMPANGENI

FROM NONGOMA TAXI RANK TURN LEFT TO THE MAIN ROAD AT THE JUNCTION TURN RIGHT ALONG R618, AND PASS ALONG BUXEDEN AND HLABISA (NO PICK AND DROP MADE), PROCEED TO MATUBATUBA, AT THE NZ JUNCTION, TURN RIGHT INTO NZ AND PROCEED TO RICHARDS BAY (DROP IS MADE, NO PICK UPS). PROCEED ALONG R34 TO EMPANGENI AND DROP OFF ONLY PASSENGERS AT 'B' RANK AND PROCEED TO 'A' RANK. OFF-LOAD, LOAD AND RETURN ALONG THE FORWARD ROUTE IN REVERSE.

ALTERNATIVE ROUTE

FROM NONGOMA TAXI RANK, TURN RIGHT ALONG R66 AND PASS ULUNDI (NO PICK OR DROP) AND PROCEED TO MELMOTH ALONG R66 AND DROP WILL BE MADE ONLY. PROCEED ALONG R34 TO NDUNDULU (DROP ONLY), AND PROCEED ALONG R34 TO EMPANGENI. OFFLOAD AND LOAD AT EMPANGENI 'A' RANK AND RETURN ALONG THE FORWARD ROUTE IN REVERSE.

12.15 | 22076|22076|00050365 - NONGOMA TO UMFOLOZI

FROM APPROVED TAXI RANK IN NONGOMA, TURN RIGHT INTO R66, PROCEED ALONG R66 AND PASS HOLINYOKA (DROPPING ONLY), TURN LEFT TO L428 TO EZIMPISINI AREA (DROPPING ONLY), AND RETURN TO R66, PROCEEDING ALONG R66 TO DENGE AREA (DROP ONLY), TURN RIGHT INTO D1819 TO KWA-MINYA AREA, INTO R618, TURN RIGHT TO NONGOMA TOWN 2 INTO R66 AND PROCEED TO KWA-GOMONDO AREA, TURN LEFT ALONG D1818 AND PROCEED TO KWAMPUNZA AREA AND RETURN TO R66. PROCEED ALONG R66 TO ESIGANGENI AREA AND TURN RIGHT INTO D1821 TO PHANGODE AND RETURN TO R66. PROCEED ALONG R66 TO MFEMFENI AREA, TURN LEFT INTO P703 TO MATHENI AREA AND UKHUKHO AND RETURN TO R66. PROCEED ALONG R66 TO KWA-MUSI AREA AND TO MFOLOZI APPROVED TAXI RANK AND RETURN ALONG THE FORWARD ROUTE IN REVERSE.

12.16 | 22076|22076|00050366 - NONGOMA TO MAPHOPHOMA

FROM APPROVE TAXI RANK IN NONGOMA, TURN LEFT INTO MAIN ROAD, INTO ESIKHALENI AREAS TURN LEFT INTO D1810 TO MAPHOPHOMA. TURN LEFT INTO D1855 TO EKUVUKENI AREA AND RETURN BACK INTO D1810. PROCEED ALONG D1810 AND TURN RIGHT INTO D1853 TO SHELEZA AND PASS MPUMALANGA AREA AND RETURN BACK INTO D1810. PROCEED ALONG D1810 AND TURN LEFT INTO D1903 TO DABHAZI AREA AND RETURN BACK INTO D1810. PROCEED ALONG D1810 AND PASS HLAMBANYATHI AREA, INTO R618 AND PASS HLABISA AND PROCEED TO MAPHOPHOMA APPROVED TAXI RANK. OFFLOAD, LOAD AND RETURN ALONG THE FORWARD ROUTE IN REVERSE.

12.17 22076l22076l00050367 - NONGOMA TO BUXEDEN

FROM APPROVED TAXI RANK IN NONGOMA, INTO R618, AT ESIPHAMBANWENI TURN RIGHT INTO D1801 TO ESIKHOKHWANENI, TURN RIGHT INTO R618. AT ODUSHWINI AREA TURN RIGHT INTO D1856 TO ESIDINSINI AND PASS NJAMPELA AREA INTO D1810, TURN RIGHT INTO R66 INTO NONGOMA MAIN ROAD.

ALTERNATIVE ROUTE

FROM APPROVED TAXI RANK IN NONGOMA UP TO R618 PROCEED TO DUSHWINI, TURN LEFT INTO D1857 TO DONGOTHULI AREA, AND RETURN BACK TO R618 AND PROCEED TO ESINKONKONKO AREA, TURN LEFT INTO D2032 TO MTHWADLANA AREA AND RETURN BACK INTO R618 TO BUXEDEN TAXI RANK. OFFLOAD, LOAD AND RETURN ALONG THE FORWARD ROUTE IN REVERSE.

12.18 | 22076|22076|00050368 - NONGOMA TO USUTHU

FROM APPROVED TAXI RANK IN NONGOMA TURN LEFT INTO R66, AT ESIGANGENI AREA TURN RIGHT TO D1821 TO PHANGODE, TURN RIGHT INTO D1820 TO USUTHU APPROVED TAXI RANK. OFFLOAD, LOAD AND RETURN ALONG THE FORWARD ROUTE IN REVERSE.



LGKZNG33-2022-NOV

REGION: ALL

Application Number: APP0145629 1)

3) Applicant: BS NKOSI ID NO. 7206195382086

Association: NONGOMA TAXI ASSOCIATION

Existing Licence Holder: NOT APPLICABLE **ID NO.** NOT APPLICABLE 5)

Type of application: NEW OPERATING LICENCE

Vehicle Type: MINIBUS 9) Region: ZULULAND

11)

7)

12.1 22076I21004R10050355 - NONGOMA TO DURBAN

Gazette Number: LGKZNG33-2022-NOV 2)

4) Applicant Address: NONGOMA

3950

Existing Licence Holder Address: 6) NOT APPLICABLE

Operating Licence Number: LGKZN0803000440 8)

1 X 15 (SEATED) + 0 (STANDING) 10)

FROM AN APPROVED NONGOMA TAXI RANK, TURN RIGHT TO NONGOMA MAIN ROAD INTO R66, PROCEED ALONG R66 AND PASS ULUNDI AND MELMOTH (NO DROP OR PICK UP WILL BE MADE). PROCEED INTO R34 AND PASS NDUNDULU AND TURN RIGHT INTO R66 AND PASS ESHOWE. FROM ESHOWE TOWN TURN LEFT TO TOTAL GARAGE (WHICH IS REFRESHMENT AREA. NO DROP OR PICK UP WILL BE MADE). PROCEED ALONG R66 AND PASS GIRGINDLOVU (NO DROP OR PICK UP WILL BE MADE), AND PROCEED TO DOKODWEN IN ZON-RAMP TURN RIGHT AND JOIN N2 TOLL ROAD, PASS THROUGH UMVOTI PLAZA AND PASS BALLITO AND TURN INTO RIGHT INTO M4 (DROP MAY BE MADE, NO PICKUPS), AND PROCEED ALONG M4 TO DURBAN INTO ORDINANCE ROAD, TURN LEFT INTO SOLDIERS WAY (DROP OFF AT THE KINGS GATE), TURN RIGHT INTO LEOPOLD ROAD REACHING WARWICK AVENUE, TURN RIGHT AND (DROP CAN BE MADE AT MARKET, NO PICK-UPS. PROCEED TO ALBERT ROAD AND TURN RIGHT TO UMNGEN! ROAD, AND EXIT LEFT TO OSBORNE STREET AT THE APPROVED TAXI RANK. OFF LOAD, LOAD AND RETURN ALONG THE FORWARD ROUTE IN REVERSE

FROM APPROVED TAXI RANK IN NONGOMA FOLLOW ROLLTE AS PER NO.1 ABOVE UP TO BALLITO, PROCEED ALONG N2 TOLL BOAD THROUGH UMVOTI PLAZA AND EXIT TO R102 AT THE GATEWAY MALL TO UMNGENI ROAD, TURN LEFT AND DROP OFF AT THE DURBAN STATION, PROCEED TO LEOPOLD ROAD AND DROP OFF AT KING'S GATE AND PROCEED ALONG AS DETAILED ABOVE.

ALTERNATIVE ROUTE FROM APPROVED TAXI RANK IN NONGOMA, PROCEED TO N2 TOLL ROAD, EXITING LEFT INTO N3. PROCEED ALONG N3, EXIT TO M13. DROP-OFF AT ENGEN GARAGE, CROSS OVER TO WARWICK AVENUE, INTO ALICE ROAD (DROP WILL BE MADE AT GREY STREET), PROCEED TO AN APPROVED RANK AT OSBORNE STREET AND RETURN ALONG ROUTE NUMBER 1 ABOVE.

22076I2202BQ10050359 - NONGOMA TO NEWCASTLE 12.2

FROM NONGOMA TAXI RANK, TURN LEFT INTO R618, PROCEED ALONG R618 TO NGOME (DROP ONLY), AND TURN LEFT INTO R69, AND CROSS OVER TO R33 ALONG VRYHEID. PROCEED ALONG R33 AND BLOOD RIVIER T-JUNCTION TURN RIGHT INTO R34 PROCEED ALONG R34 TO UTRECHT (DROP CAN BE MADE ONLY), PROCEED ALONG R34 AND PASS OSIZWENI AND MADADENI (NO DROP ONLY) AND PROCEED TO NEWCASTLE, INTO NEWCASTLE TAXI RANK. OFF LOAD, LOAD AND RETURN ALONG THE FORWARD ROUTE IN REVERSE.

12.3 2207612207.1510050360 - NONGOMA TO VRYHEID

FROM NONGOMA TAXI RANK, TURN LEFT INTO R618, PROCEED ALONG R618 TO NGOME (DROP CAN BE MADE ONLY), PROCEED ALONG R618 AND

TURN LEFT INTO R69, PROCEED ALONG TO VRYHEID TAXI RANK. OFFLOAD, LOAD AND RÈTURN ALONG FORWARD HOUTE IN REVERSE

12.4 22076I22076I00050361 - NONGOMA TO PONGOLA

FROM NONGOMA TAXI RANK, TURN RIGHT INTO R66, PROCEED ALONG R66 AND PASS MAHLANGASI (DROP CAN BE MADE), AND PROCEED TO MAGUDU ALONG R66, AT THE T JUNCTION TURN LEFT ALONG N2 ROAD, ENTERING TOWN, AND TURN RIGHT TO THE APPROVED TAXI RANK IN PONGOLA. OFF-LOAD, LOAD AND RETURN ALONG FORWARD ROUTE IN REVERSE.

22076I22077Z10050362 - NONGOMA TO MKHUZE 12.5

> FROM NONGOMA TAXI RANK, TURN LEFT TO MAIN ROAD AND PROCEED TO THE JUNCTION AND TAKE RIGHT ALONG R618 AT SIPHAMBANWENI, TURN LEFT ALONG P234, AND PASS EKUTHOKOZENI (PICK-UPS IS MADE SUBJECT TO CONDITION 5 BELOW), PROCEED ALONG P234 TO N2 AND CROSS OVER TO N2 TO MKHUZE MAIN ROAD AND TURN LEFT TO APPROVED TAXI RANK AT MKHUZE. OFFLOAD AND LOAD RETURN ALONG THE FORWARD BOUTE IN REVERSE

12.6 22076I2207XJ10050363 - NONGOMA TO EMPANGENI

> FROM NONGOMA TAXI RANK TURN LEFT TO THE MAIN ROAD AT THE JUNCTION TURN RIGHT ALONG R618, AND PASS ALONG BUXEDEN AND HLABISA (NO PICK AND DROP MADE), PROCEED TO MATUBATUBA, AT THE N2 JUNCTION, TURN RIGHT INTO N2 AND PROCEED TO RICHARDS BAY (DROP IS MADE, NO PICK UPS). PROCEED ALONG R34 TO EMPANGENI AND DROP OFF ONLY PASSENGERS AT 'B' RANK AND PROCEED TO 'A' RANK. OFF-LOAD, LOAD AND RETURN ALONG THE FORWARD ROUTE IN REVERSE.

ALTERNATIVE ROUTE

FROM NONGOMA TAXI RANK, TURN RIGHT ALONG R66 AND PASS ULUNDI (NO PICK OR DROP) AND PROCEED TO MELMOTH ALONG R66 AND DROP WILL BE MADE ONLY. PROCEED ALONG R34 TO NDUNDULU (DROP ONLY), AND PROCEED ALONG R34 TO EMPANGENI. OFFLOAD AND LOAD AT EMPANGENI 'A' RANK AND RETURN ALONG THE FORWARD ROUTE IN REVERSE.

12.7 22076I11008Z10050364 - NONGOMA TO JOHANNESBURG

FROM NONGOMA APPROVED TAXI RANK, TURN LEFT AT JUNCTION, TURN RIGHT INTO R618, PROCEED ALONG R618 INTO R69. PROCEED ALONG R69 AND PASS VRYHEID AND CROSS OVER INTO R33; AT BLOOD RIVIER T JUNCTION TURN RIGHT INTO R34, AND PASS UTRECHT AND NEWCASTLE (NO PICK UP OR DROP WILL BE MADE). AT NEWCASTLE TURN RIGHT INTO N11. PROCEED ALONG N11 TO VOLKRUST (REFRESHMENT POINT) (NO PICK UP PICK), TURN LEFT INTO R23 AND PROCEED TO STANDERTON, HEIDELBERG AND BALFOUR (DROP CAN BE MADE, NO PICKS UPS), AND PROCEED INTO N3 SUBWAY AND TURN RIGHT INTO N3. PROCEED ALONG N3 TO JOHANNESBURG, AND PASS BOKSBURG, VOSLOORUS (NO PICK OR DROP) AND TURN LEFT INTO M2. PROCEED ALONG M2 AND TURN LEFT INTO M2. PROCEED ALONG M2 AND TURN LEFT INTO M3. PROCEED ALONG M3 AND TURN LEFT INTO M3. PROCEED ALONG M3. PROCEED ALONG M3. TO M3. PROCEED ALONG M3. PROCEED ALONG M3. PROCEED ALONG M3. PR

12.8 22076I22076I00050366 - NONGOMA TO MAPHOPHOMA

FROM APPROVE TAXI RANK IN NONGOMA, TURN LEFT INTO MAIN ROAD, INTO ESIKHALENI AREAS TURN LEFT INTO D1810 TO MAPHOPHOMA. TURN LEFT INTO D1855 TO EKUVUKENI AREA AND RETURN BACK INTO D1810. PROCEED ALONG D1810 AND TURN RIGHT INTO D1853 TO SHELEZA AND PASS MPUMALANGA AREA AND RETURN BACK INTO D1810. PROCEED ALONG D1810 AND TURN LEFT INTO D1903 TO DABHAZI AREA AND RETURN BACK INTO D1810. PROCEED ALONG D1810 AND PASS HLAMBANYATHI AREA, INTO R618 AND PASS HLABISA AND PROCEED TO MAPHOPHOMA APPROVED TAXI RANK. OFFLOAD, LOAD AND RETURN ALONG THE FORWARD ROUTE IN REVERSE.



LGKZNG33-2022-NOV

REGION: ALL

Application Number: APP0145792

Applicant: T NGCOBO 3) ID NO. 7706095643081 Association: NOT AVAILABLE

Existing Licence Holder: NOT APPLICABLE 5)

ID NO. NOT APPLICABLE

Type of application: NEW OPERATING LICENCE 7)

Vehicle Type: OTHER 9)

Region: ETHEKWENI AND ILEMBE 11)

2) Gazette Number: LGKZNG33-2022-NOV

4) Applicant Address: 56 COLCHESTER AVENUE VERULAM

Existing Licence Holder Address: NOT APPLICABLE 6)

Operating Licence Number: NOTAVAILABLE 8)

1 X 0 (SEATED) 10)

12.1

KZPRERC2888464 - SCHOLARS AND THEIR PERSONAL EFFECTS:
HOUSE NO.56 COLCHESTER AVENUE TO EVEREST HEIGHTS PRIMARY SCHOOL
THE VEHICLE STARTS AT HOME HOUSE NO.56 COLCHESTER AVENUE TURN RIGHT PROCEED STRAIGHT AT T-JUNCTION TURN LEFT TO JOIN
GREENWOOD CLOSE PROCEED STRAIGHT AT T-JUNCTION TURN LEFT TO JOIN CHARING CROSS LANE PROCEED TO HOUSE NO.1205 AND PICK UP 5
LEARNERS PROCEED TO HOUSE NO.1211 AND PICK UP 4 LEARNERS MAKE A U-TURN PROCEED AT T-JUNCTION TURN LEFT TO JOIN GREENWOOD
CLOSE PROCEED STRAIGHT AT T-JUNCTION TURN LEFT TO JOIN CAMBRIDGE STREET PROCEED TO HOUSE NO.1565 AND PICK UP 2 LEARNERS
PROCEED TO HOUSE NO.1569 AND PICK UP 4 LEARNERS MAKE A U-TURN PROCEED THEN TURN LEFT TO JOIN GREENWOOD CLOSE PROCEED
STRAIGHT AT T-JUNCTION TURN RIGHT TO JOIN OLD MAIN ROAD PROCEED STRAIGHT AT THE CROSS ROADS TURN LEFT TO JOIN JABU NGCOBO
DRIVE PROCEED PASS THE ROBOTS PROCEED STRAIGHT TILL I JOIN LEFLAND STREET PROCEED STRAIGHT AT THE ROBOTS TURN LEFT TO JOIN
TODD STREET PROCEED PASS DI'S CAR WASH PROCEED STRAIGHT AT CROSS ROADS TURN RIGHT TO JOIN HIGH STREET PROCEED STRAIGHT AT
T-JUNCTION TURN LEFT TO JOIN AUSTIN ROAD PROCEED STRAIGHT TILL I REACH EVEREST HEIGHTS PRIMARY SCHOOL AND DROP OFF ALL
LEARNERS.

IRETURN HOME PARK THE VEHICLE AND WAIT FOR SCHOOL DEPARTURE AND LUSE THE CAME BOUTS TO RECOVER TO THE TOWN OF THE PROCEED TOWN.

RETURN HOME PARK THE VEHICLE AND WAIT FOR SCHOOL DEPARTURE AND LUSE THE SAME ROUTE TO DROP THEM OFF THEIR HOMES.



LGKZNG33-2022-NOV

REGION: ALL

Application Number: APP0145806

Applicant: B MOODLEY 3) ID NO. 6212285175084 Association: NOT AVAILABLE

Existing Licence Holder: NOT APPLICABLE **ID NO.** NOT APPLICABLE 5)

Type of application: NEW OPERATING LICENCE 7)

Vehicle Type: OTHER 9)

Region: ETHEKWENI AND ILEMBE 11)

2) Gazette Number: LGKZNG33-2022-NOV

4) **Applicant Address:** FLAT 0 DORR 3 CHELMSFORD HEIGHTS TONGAAT 4399

Existing Licence Holder Address: NOT APPLICABLE 6)

Operating Licence Number: NOTAVAILABLE 8)

1 X 0 (SEATED) 10)

12.1 KZPRERC2889003 - SCHOLARS AND THEIR PERSONAL EFFECTS:

KZPRERC2889003 - SCHOLARS AND THEIR PERSONAL EFFECTS:
HOME FLAT 0, DOOR 3 CHELMSFORD HEIGHTS TO SILVERDALE PRIMARY SCHOOL
THE VEHICLE STARTS AT HOME FLAT 0, DOOR 3 CHELMSFORD HEIGHTS TURN LEFT TO CASSIA ROAD PROCEED STRAIGHT TURN RIGHT TO FLAME
ROAD PICK UP 2 LEARNERS AT HOUSE NO.14 PROCEED STRAIGHT PICK UP 2 LEARNERS AT HOUSE NO.19 PROCEED TO JOIN MITHA ROAD PICK UP 1
LEARNER AT HOUSE NO.25 PROCEED STRAIGHT AND PICK UP 2 LEARNERS AT HOUSE NO.29 U-TURN TO CASSIA ROAD PROCEED TURN LEFT TO
FLAME ROAD PROCEED STRAIGHT TURN RIGHT TO MARAYA ROAD PROCEED TURN LEFT TO CORONATION ROAD PROCEED PASS DSTV INSTALLERS
TONGAAT PROCEED TURN RIGHT TO ARUM AVENUE AND REACH SILVERDALE PRIMARY SCHOOL AND DROP OFF ALL LEARNERS.
I THEN RETURN HOME AND WAIT FOR SCHOOL DEPARTURE AND I USE THE SAME ROUTE TO DROP OFF ALL LEARNERS AT THEIR RESPECTIVE
HOMES.



LGKZNG33-2022-NOV

REGION: ALL

Application Number: APP0145816

Applicant: CM MTHETHWA 3) ID NO. 7111305636084 Association: NOT AVAILABLE

Existing Licence Holder: NOT APPLICABLE ID NO. NOT APPLICABLE

Type of application: NEW OPERATING LICENCE 7)

Vehicle Type: OTHER 9)

5)

Region: ETHEKWENI AND ILEMBE 11)

2) Gazette Number: LGKZNG33-2022-NOV

4) **Applicant Address:** 35 ZONDI STREET SANDFIELDS TONGAAT 4380

Existing Licence Holder Address: NOT APPLICABLE 6)

Operating Licence Number: NOTAVAILABLE 8)

1 X 0 (SEATED) 10)

12.1 KZPRERC2891943 - SCHOLARS AND THEIR PERSONAL EFFECTS:

KZPRERC2891943 - SCHOLARS AND THEIR PERSONAL EFFECTS:
HOUSE NO.35 ZONDI STREET TO TONGAAT PRIMARY SCHOOL
THE VEHICLE STARTS AT HOME HOUSE NO.35 ZONDI STREET WITH 3 LEARNERS TURN RIGHT PROCEED TO HOUSE NO.38 AND PICK UP 4 LEARNERS
PROCEED STRAIGHT AT T-JUNCTION TURN RIGHT TO JOIN SANDFIELDS ROAD PROCEED THEN TURN RIGHT PROCEED THEN TURN RIGHT TO JOIN
THEMBELIHLE CRESCENT PROCEED PASS NEW TOWN HALL PROCEED TO HOUSE NO.1025 AND PICK UP 1 LEARNER PROCEED TO HOUSE NO.1033
AND PICK UP 2 LEARNERS PROCEED STRAIGHT AT T-JUNCTION TURN RIGHT TO JOIN THABD AVENUE PROCEED TO HOUSE NO.2110 AND PICK UP 2
LEARNERS PROCEED STRAIGHT AT HOUSE NO.2123 AND PICK UP 3 LEARNERS MAKE A U-TURN PROCEED STRAIGHT AT T-JUNCTION TURN RIGHT
SANDFIELDS ROAD PROCEED AT THE CROSS ROADS TURN LEFT TO JOIN NOODSBERG ROAD PROCEED STRAIGHT AT T-JUNCTION TURN RIGHT
SANDFIELDS ROAD PROCEED AT THE CROSS ROADS TURN LEFT TO JOIN NOODSBERG ROAD PROCEED STRAIGHT AT T-JUNCTION TURN RIGHT TO JOIN VAN ROVA ROAD
PROCEED STRAIGHT AT T-JUNCTION TURN RIGHT TO JOIN HAMBANATHI ROAD PROCEED STRAIGHT AT T-JUNCTION TURN LEFT TO JOIN CHILI ROAD
PROCEED STRAIGHT TILL I REACH MBONISWENI PRIMARY SCHOOL AND DROP OFF 7 LEARNERS MAKE A U-TURN PROCEED TO GOPALALL HURBAN
ROAD TURN RIGHT PROCEED STRAIGHT AT THE ROBOTS TURN LEFT TO JOIN VICTORIA AVENUE PASS SPORTS CENTER PROCEED STRAIGHT PASS
THE CROSS ROADS AND JOIN HIGH STREET PROCEED STRAIGHT TILL I REACH TONGAAT PRIMARY SCHOOL AND DROP OFF 8 LEARNERS.
I RETURN HOME PARK THE VEHICLE AND WAIT FOR SCHOOL DEPARTURE AND I USE THE SAME ROUTE TO DROP THEM OFF THEIR HOMES



LGKZNG33-2022-NOV

REGION: ALL

Application Number: APP0145632

Applicant: BT NDLOVU 3) ID NO. 8002100365087 Association: NOT AVAILABLE

Existing Licence Holder: NOT APPLICABLE 5)

ID NO. NOT APPLICABLE

Type of application: NEW OPERATING LICENCE 7)

Vehicle Type: OTHER 9)

Region: ETHEKWENI AND ILEMBE 11)

2) Gazette Number: LGKZNG33-2022-NOV

4) Applicant Address: H1039 LEZINDONI LANE NTUZUMA TOWNSHIP

Existing Licence Holder Address: NOT APPLICABLE 6)

Operating Licence Number: NOTAVAILABLE 8)

1 X 0 (SEATED) 10)

12.1

KZPRERC2889395 - SCHOLARS AND THEIR PERSONAL EFFECTS:
NO.H1039 LEZINDONI LANE TO ALLINGHAM PRIMARY SCHOOL
THE VEHICLE START AT HOME HOUSE NO.H1039 LEZINDONI LANE THEN TURN RIGHT TO AMAVIYO LANE TO PICK UP 1 LEARNER AT HOUSE NO.H128
THEN TURN LEFT ON THE SAME ROAD TO PICK UP 1 LEARNER AT HOUSE NO.H160 THEN TURN RIGHT PASS SIBIYA TUCKSHOP TO UMSUNGULI WALK
THEN TURN LEFT TO IWAYINI GROVE TO PICK UP 1 LEARNER THEN TAKE A U-TURN TO JOIN UMSUNGULI WALK PROCEED THEN TURN LEFT TO JOIN
SIVUNGUVUNGU LANE TO PICK UP 1 LEARNER AT HOUSE NO.H894 THEN PROCEED TILL JOIN ASIZWANGA ROAD TO PICK UP 1 LEARNER AT HOUSE
NO.H894 THEN PROCEED TILL REACH T-JUNCTION THEN TURN RIGHT TO JOIN ITHENDELE ROAD THEN BEFORE NOZAZA GARAGE TURN RIGHT TO
JOIN UNNAMED ROAD TO PICK UP 2 LEARNERS AT HOUSE NO.GL783 THEN PROCEED TO PICK UP 3 LEARNERS AT HOUSE NO.G2230 THEN GO DOWN
TILL REACH T-JUNCTION THEN TURN RIGHT TO JOIN XOLANI NGCOBO WALK THEN TURN LEFT TO JOIN ITHENDELE ROAD THEN PASS THE ROBOT
PROCEED WITH PHOENIX HIGHWAY TILL REACH THE ROBOT THEN TURN LEFT TO JOIN FENHAMD DRIVE THEN PROCEED AND REACH FERRHAM
PRIMARY SCHOOL TO DROP OFF 3 LEARNERS, THEN PROCEED PASS THE SHELL GARAGE THEN PROCEED STRAIGHT THEN TURN RIGHT AND
REACH REDFAN PRIMARY SCHOOL AND DROP OFF 2 LEARNERS, THEN PROCEED STRAIGHT AND TURN LEFT AND REACH ALLINGHAM PRIMARY
SCHOOL AND DROP OFF 4 LEARNERS.

SCHOOL AND DROP OFF 4 LEARNERS.
THEN GO BACK HOME TO PARK AND WAIT FOR SCHOOL DEPARFURE AND USE THE SAME ROUTE IN THE AFTERNOON WHEN PICK UP LEARNERS FROM SCHOOL TO DROP THEM AT THEIR HOMES.



LGKZNG33-2022-NOV

REGION: ALL

Application Number: APP0145865

Applicant: D MOODLEY 3) ID NO. 7808050093086 Association: NOT AVAILABLE

Existing Licence Holder: NOT APPLICABLE 5)

ID NO. NOT APPLICABLE

Type of application: NEW OPERATING LICENCE 7)

Vehicle Type: OTHER 9)

Region: ETHEKWENI AND ILEMBE 11)

2) Gazette Number: LGKZNG33-2022-NOV

Applicant Address: 4) 13 KHAN STREET TONGAAT

Existing Licence Holder Address: NOT APPLICABLE 6)

Operating Licence Number: NOTAVAILABLE 8)

1 X 0 (SEATED) 10)

12.1

KZPRERC2889689 - SCHOLARS AND THEIR PERSONAL EFFECTS:
HOUSE NO. 13 KHAN STREET TO MITCHFORD PRIMARY SCHOOL
THE VEHICLE STARTS AT HOME HOUSE NO. 13 KHAN STREET TURN RIGHT TO DULARIA STREET PROCEED STRAIGHT TURN RIGHT TO MAHARAJ
STREET PICK UP 2 LEARNERS AT HOUSE NO. 6 PROCEED STRAIGHT PICK UP 3 LEARNERS AT HOUSE NO. 16 PROCEED TURN RIGHT TO VANROVA
ROAD PROCEED PICK UP 3 LEARNERS AT HOUSE NO. 19 PROCEED AND PICK UP 2 LEARNERS AT HOUSE NO. 22 U-TURN TO DULARIA STREET
PROCEED STRAIGHT TO JOIN MITALIF ROAD PROCEED PASS BUILD IT TONGAAT TURN RIGHT TO GOPALALL HURBANS ROAD PROCEED STRAIGHT
TURN RIGHT TO CORONATION ROAD PROCEED TURN LEFT TO DAFFODIL DRIVE PROCEED PASS ECO PARK AND FLY @ KING SHAKA PROCEED TURN
RIGHT TO DAFFODIL DRIVE AND REACH MITCHFORD PRIMARY SCHOOL AND DROP OFF ALL LEARNERS.
I THEN RETURN HOME AND WAIT FOR SCHOOL DEPARTURE AND I USE THE SAME ROUTE TO DROP OFF ALL LEARNERS AT THEIR RESPECTIVE
HOMES.



LGKZNG33-2022-NOV

REGION: ALL

Application Number: APP0145895

Applicant: P MOONSAMY 3) ID NO. 7308030178081 Association: NOT AVAILABLE

Existing Licence Holder: NOT APPLICABLE 5)

ID NO. NOT APPLICABLE

Type of application: NEW OPERATING LICENCE 7)

Vehicle Type: OTHER 9)

Region: ETHEKWENI AND ILEMBE 11)

2) Gazette Number: LGKZNG33-2022-NOV

Applicant Address: 4) 50 SASTRI CIRCLE BELVEDERE

Existing Licence Holder Address: NOT APPLICABLE 6)

Operating Licence Number: NOTAVAILABLE 8)

1 X 0 (SEATED) 10)

12.1

KZPRERC2889885 - SCHOLARS AND THEIR PERSONAL EFFECTS:
HOUSE NO.50 SASTRI CIRCLE TO FLAMBEL PRIMARY SCHOOL
THE VEHICLE STARTS AT HOME HOUSE NO.50 SASTRI CIRCLE WITH 2 LEARNERS TURN LEFT PROCEED STRAIGHT AT T-JUNCTION TURN RIGHT TO
JOIN BELVEDERE DRIVE PROCEED THEN TURN LEFT TO JOIN MAHATMA GHANDI CRESCENT PROCEED TO HOUSE NO.221 AND PICK UP 4 LEARNERS
PROCEED STRAIGHT AT CROSS ROADS TURN LEFT TO JOIN NADERI ROAD PROCEED THEN TURN RIGHT TO JOIN AZAD AVENUE PROCEED TO
HOUSE NO.611 AND PICK UP 3 LEARNERS PROCEED TO HOUSE NO.615 AND PICK UP 1 LEARNER PROCEED STRAIGHT AT HOUSE NO.815 PICK UP 4
LEARNERS PROCEED AT T-JUNCTION TURN RIGHT TO JOIN MAHATMA GHANDI CRECENT PROCEED STRAIGHT AT T-JUNCTION TURN LEFT TO REJOIN SASTRI CIRCLE PROCEED TO FLAMBEL PRIMARY SCHOOL AND DROP OFF ALL LEARNERS
I RETURN HOME PARK THE VEHICLE AND WAIT FOR SCHOOL DEPARTURES AND I USE THE SAME ROUTE TO DROP THEM OFFTHEIR HOMES.



LGKZNG33-2022-NOV

REGION: ALL

Application Number: APP0145903 1)

3) Applicant: ET MNGADI ID NO. 7305120873084

Association: VULAMEHLO TAXI OWNERS ASSOCIATION

Existing Licence Holder: ZJ MNYANDU 5)

ID NO. 6303255328082

Type of application: NORMAL TRANSFER 7)

9) Vehicle Type: MINIBUS

Region: UGU-OGWINI 11)

Gazette Number: LGKZNG33-2022-NOV 2)

4) Applicant Address: O BOX 564 **UMZINTO** 4200

Existing Licence Holder Address: PO. BOX 564 6)

UMZINTO

8) Operating Licence Number: LGKZN1003001724

10) 1 X 15 (SEATED) + 0 (STANDING)

12.1 22067422066V10055288 - TSHEKOMBE TO UMZINTO

> FROM PICK-UP POINTS IN SETTLEMENTS SUCH AS ESIKEBHENI, QIKO, LEMBE, MANDLAKAPHELI, ETC, THEN TRAVEL ALONG MARKED AND UNMARKED ROADS SUCH AS D1109, D1068, D1069, ETC, PROCEED ALONG ROAD NUMBER P77 AND PICK-UP PASSENGERS AT EMSAHWENI TAXI RANK THEN DRIVE ALONG ROAD NUMBER P77/0 AND J01N ROAD NUMBER P179/3 WHICH LEADS TO AMANDAWE JUCTION TAXI RANK AT THE CORNER PF P197/3 AND P188 THEN SET DOWN PASSENGERS OF DERPARTING TO UMZINTO. DRIVE ALONG P197/3 BECOMING MAIN ROAD IN UMZINTO AND TURN RIGHT INTO ROAD NUMBER R16 AND DRIVE BACK USING MAIN ROAD AND THEN RIGHT INTO THE TAXI RANK IN UMZINTO.

REVERSE ROUTE

FROM UMZINTO TAXI RANK TURN RIGHT INTO MAIN ROAD BECOMING ROAD NUMBER P197 /3 THEN DRIVE BACKWARDS USING THE SAME FORWARD ROUTE.

12.2 2206SL2206SH00055297 - AMANDAWE TO SCOTTBURGH

> FROM AMANDAWE JUCTION TAXI RANK PROCEED ALONG R102/ P188 TURN RIGHT INTO R102 SCOTTBURGH DIRECTION THEN LEFT AIRTH STREET THEN PARK IN THE TAXI RANK IN SCOTTBURGH

> FOR PURPOSE OF SETTING DOWN PASSENGERS WHOSE DESTINATION POINTS IS PARK RYNE, PROCEED ALONG AIRTH STREET TOWARDS SCOTT STREET TRAFFIC CIRCLE THEN DRIVE BACK INTO AIRTH STREET AND DRIVE STRAIGHT THEN TURN LEFT INTO R102 AND FOLLOW THE SAME FORWARS ROUTE IN REVERSE, AS STATED ABOVE IN 12. THE DIRECTION WILL LEAD BACK TO THE STARTING POINT IN AMANDAWE JUNCTION. TO PARK RYNE, PROCEED LEFT ALONG R102 AND DRIVE STRAIGHT INTO PARK RYNE TAXI RANK ON THE LEFT HAND SIDE. AFTER SETTING DOWN

PASSENGERS USING THE ROAD R102 TO THE STARTING POINT. 12.3 2206SP2206SH10055299 - AMAHLONGWA TO SCOTTBURGH

> FORM PICK-UP POINTS IN AMAHLONGWA RURAL AREA ALONG ALL UNMARKED ROADS WHICH LEAD TO THE MAIN ROAD NUMBER P197/3, TURN LEFT INTO ROAD NUMBER P188 BECOMING R102 SCOTTBURGH DIRECTION THEN FOLLOW THR ROUTE AS STATED IN ROUTE 12 ABOVE TO BOTH **DESTINATION POINTS** REVERSE ROUTE:
> SAME AS THE REVERSE ROUTE IN 12 ABOVE, THEN ALONG ROAD NUMBER P197/ 3 DRIVE BACK TO ALL PICK-UP POINTS USING THE SAME FORWARD

> ROUTES WHICJ WERE USE IN 12 ABOVE.

12.4 22067422066O00055312 - MKHUNYA TO UMZINTO

FROM ALL PICK-UP POINTS ALONG ALL MARKED AND UNMARKED ROARDS PROCEED ALONG P197/3 TURN BACK AT AMANDAWE JUCTION CORNER OF P197/3 AND P188 THEN PROCEED ALONG P197/3 UNTIL ARRIVING AT A DESTINATION POINT.

REVERSE ROUTE: FROM THE TAXI RANK IN UMZINTO DRIVE BACKWARDS THEN PROCEED ALONG TO ALL THE PICK-UP POINTS.

12.5 22067422066O00055313 - JONNY TO UMZINTO

FROM ALL PICK-UP POINTS ALONG ALL MARKED AND UNMARKED ROADS PROCEED ALONG P197/3 THEN FOLLOW THE ROUTE TO THE DESTINATION

POINTS.

USE THE SAME REVERSE ROUTE THEN PROCEED ALONG TO ALL THE PICK-UP POINTS

12.6 2206SW2206LS00055277 - DUDUDU TO DURBAN

FROM DUDUDU TAXI RANK PICK-UP PASSENGERS FROM ALL MAIN SUCH AS D1112 AND OTHER UNMARKED ROADS, THEN DRIVE ALONG ROAD NUMBER P77 BECOMING P77/ 0 WHICH BECOMES P197/3 TURN RIGHT INTO ROAD NUMBER P78 THEN LEFT INTO N2 FREEWAY TOWARDS NORTH AND DRIVE ALONG AS STATED IN ROUTE1 ABOVE.

ALONG P197/3 TURN RIGHT INTO P188 THEN LEFT INTO N2 FREEWAY NORTH AND PROCEED AS STATED IN ROUTE 1 ABOUVE.

FROM NUMBER 68A IN DURBAN DRIVE BACKWARDS AS STATED ABOVE ROUTE 1 THEN ALONG N2 FREEWAY EITHER TURN RIGHT INTO ROAD NUMBER P188 OR TAKE AN OFF RAMP AT UMKOMAAS AND JOIN ROAD NUMBER P78 TOWARDS THE LEFT THEN DRIVE BACK TO THE STARTING POINT USING THE SAME FORWARD ROUTE.

12.7 2206742206SW10055290 - VULINDLELA RURAL AREA TO UMKOMAAS

> FROM PICK-UP POINTS IN ALL SETTLEMENTS IN VULINDLELA AREA AND TRAVEL ALONG MARKED AND UNMARKED ROADS SUCH AS D963, D152, D736, ETC THEN PROCEED ALONG CROWDER MAIN ROAD AND / OR D1112 TOWARDS DUDUDU PICK-UP PASSENGERS AT TSHENKOMBE AREA AND EMSAHWENI TAXI RANK THEN DRIVE BACKWARDS ALONG THE SAME ROADS. FROM CROWDER MAIN ROAD TURN RIGHT INTO ROAD NUMBER P197 /3 THEN LEFT INTO ROAD NUMBERP78 AND PROCEED STRAIGHT THEN RIGHT INTO ROBINSON STREET AND LEFT INTO BISSET STREET THEN PARK AT A CORNER OF PATTERSON STREET AND BISSET STREET IN UMKOAAS TAXI RANK.

FROM LIMKOMAAS TAXI RANK JOIN PATTERSON STREET BECOMING MACLEAN STREET AND THEN PROCEED ALONG JOINING ROAD NUMBER P78 EITHER TURN RIGHT INTO CALENDULA AVENUE THEN PROCEED ALONG ROAD NUMBER P78 AND TURN RIGHT INTO P197/3 THEN JOIN CROWDER MAIN ROAD USING THE SAME FORWARD ROUTE IN REVERSE.



LGKZNG33-2022-NOV

REGION: ALL

12.8 2206SL2206LS10055295 - AMANDAWE TO DURBAN

FROM AMANDAWE JUCTION TAXI RANK PROCEED ALONG R102 / P188 TURN LEFT INTO N2 FREEWAY TOWARDS NORTH AND DRIVE ALONG AS

ALTERNATIVELY:

FROM AMANDAWE JUNCTION TAXI RANK PROCEED ALONG ROAD NUMBER P197 / 3 TURN RIGHT INTO ROAD NUMBER P78 THEN LEFT INTO N2 FREEWAY NORTH AND THEN PROCEED AS STATED IN ROUTE 1. ALTERNATIVELY:

DROM AMANDAWE JUNCTION TAXI RANK PROCEED ALONG ROAD NUMBER P197/3 DRIVE STRAIGHT AND AFTER PASSING SAPPI THEN MAGABHENI AND TURN RIGHT AND JOIN N2 FREEWAY NORTH.

12.9 2206SL2206LS10055308 - AMANDAWE TO DURBAN

FROM AMANDAWE JUCTION TAXI RANK PROCEED ALONG P188 BECOMING R102 SCOTTSBURGH DIRECTION TURN LEFT INTO R102 UMKOMAAS PROCEED ALONG R102 PASSING IIFRACOMBE THEN DRIVE TO THE DESTINATION POINTS USING THE SAME FORWARD ROUTE IN 1 ABOVE.

FROM AMANDAWE JUCTION TAXI RANK PROCEED ALONG P197/3 TURN RIGHT INTO P78 THEN LEFT INTO N2 FREEWAY NORTH AND DRIVE ALONG AS STATED ABOVE IN ROUTE 1 CARRY ON WITH P78 BECOMING MACLEAN STREET THEN TURN RIGHT INTO PATTERSON STREET BECOMING HARVEY STREET, TURN LEFT INTO MOODIE STREET THE RIGHT INTO R102 FROM SCOTTBURGH. AFTER PASSING IIFRACOMBE THEN UMGABABA CONTINUED ALONG AND FOLLOW THE SAME FORWARD ROUTE IN 1 ABOVE. REVERSE ROUTE FROM RANK NUMBER 68A IN DURBAN FOLLOW THE REVERSE ROUTE AS STATED IN 1 ABOVE THEN ALONG N2 FREEWAY EITHER TAKE AN OFF RAMP AT UMKOMAAS AND JOIN P78 THEN DRIVE BACKWARDS USING THE SAME FORWARD ROUTE IN REVERSE TO THE STARTING POINT OR TURN LEFT INTO R102 SCOTTBURGH THEN RIGHT INTO P188 AND DRIVE BACK TO THE STARTING POINT.

12.10 2206SW21004R00055270 - UMKOMAAS TO DURBAN

FROM THE TAXI RANK IN UMKOMAAS DRIVE ALONG PATTERSON STREET BECOMING HARVEY ROAD TURN LEFT INTO MOODIE STREET THEN CONTINUE AND TURN RIGHT INTO R102 FROM SCOTTBURGH, AND PROCEED STRAIGHT ALONG R102 NORTH PASSING IIFRACOMBE, AND EITHER TURN LEFT INTO P491 WHICH LEADS TO N2 FREEWAY TOWARDS NORTH

FOR THE PURPOSES OF SETTING DOWN PASSENGERS EN ROUTE CONTINUE ALONG R102. TURN LEFT INTO R603 (KINGSWAY/WINKLESPRUIT) AND RIGHT INTO N2 ON RAMP PROCEED ALONG N2 FREEWAY THEN LEFT INTO SEADOONE ROAD DOONSIDE OFF RAMP AFTER SETTING DOWN PASSENGERS AT A DESIGNATED AREA DRIVE BACK TO N2 FREEWAY NORTHWADS. TURN LEFT INTO ADAMS ROAD OFF RAMP AND LEFT INTO LEWIS DRIVE THEN LEFT AGAIN INTO ADAMS ROAD IN AMANZIMTOTI. TURN RIGHT INTO KINGSWAY R102 AND LEFT INTO ADAMS ROAD AND THEN DRIVE BACK INTO N2 FREEWAY.

TURN LEFT INTO MOSS KOLNIC DRIVE, RIGHT INTO R102 KINGSWAY AND THEN PROCEED ALONG R102 PASSING KINGSWAY HISPITAL. LEFT INTO HEATHER ROAD AND LEFT AGAIN INTO DICKENS ROAD THEN RIGHT INTO N2 FREEWAY NORTHWARDS AND CONTINUED DRIVING ALONG THE FREEWAY. ON ARRIVAL AT PROSPECTON TURN LEFT INTO JOYNER ROAD BECOMING JEFFELS ROAD AND PROCEED ALONG THEN TURN RIGHT INTO WILCOX ROAD M35 AND THEN TURN RIGHT INTO PROSPECTON ROAD THEN LEFT INTO N2 FREEWAY NORTHWARDS AND PROCEED ALONG TOWARDS DURBAN.

ALTERNATIVELY

TURN LEFT INTO PROSPECTON ROAD AND RIGHT INTO OLD MAIN ROAD AND RIGHT INTO PRINCE MCWAYIZENI DRIVE. TURN RIGHT INTO M30 THEN JOIN R102 SOUTH COAST ROAD TOWARDS MEREBANK THEN DURBAN.

ALTERNATEVELY.

FROM OLD MAIN ROAD IN ISIPINGO AREA TURN RIGHT INTO RANA ROAD THEN THEN LEFT INTO R102 TOWARDS DURBAN. PROCEED ALONG AND JOIN M4 INKOSI ALBERT LUTHULI AND CONTINUE DRIVING ALONG M4, OR TURN LEFT INTO AN OFF RAMP NEAR CLAIRWOOD HORSE RACE COURSE AND PROCEED ALONG HIMALAYAS ROAD THEN TURN RIGHT INTO R102 SOUTH COAST ROAD.

AI TERNATIVEI Y

TURN RIGHT INTO QUALITY STREET IN JACOBS EITHER TURN LEFT INTO M4 INKOSI ALBERT OR PRECEED ALONG QUALITY STREET THEN TURN LEFT INTO BALFOR ROAD BECOMING JACOBS ROAD THEN RIGHT INTO M4 ON RAMP AND DRIVE ALONG TOWARDS DURBAN. ALONG SOUTH COAST ROAD

TURN LEFT INTO M7 / EDWIN SWALES DRIVE THEN RIGHT INTO R102 UMBILO DIRECTION AND PROCEED ALONG R102N BECOMING UMBILO ROAD . AND FINALLY TURN RIGHT INTO BEREA AND JOIN WEST STREET.. (B) PROCEED AND JOIN WISLEY ROAD TOWARDS MAYDON WARF THEN JOIN MYDON ROAD AND TURN LEFT INTO M11 / MOORE ROAD.

C)LEFT INTO M7 RIGHT ON M5 TOWARDS UMBILO DIRECTION AGAIN INTO UMBILO ROAD BECOMING THEN DRIVE FORWARD AS STATED IN ARAGRAPH 9A0 ABOVE

2206SW2209WC00055311 - UMKOMAAS TO UMGABABA. 12.11

FROM THE TAXI BANK IN UMKOMAAS DRIVE ALONG PATTERSON STREET BECOMING HARVEY STREET THEN TURN LEFT INTO MOODIE STREET AND RIGHT INTO R102 FROM SCOTTBURGH, CONTINUED ALONG PASSING IIFRACOMBE THEN ARRIVE AT UMGABABA.

FROM A TAXI RANK IN UMGABABA JOIN R102 THEN DRIVE ALONG BACK TO THE STARTING POINT.

12.12 2206742206LS10055286 - JONNY RURAL TO DURBAN

FROM PICK-UP POINTS IN MARKED AND UNMARKED ROADS SUCH AS D971, D972, TWO STICKS ROAD, ETC. AND PROCEED ALONG ROAD NUMBER P77 AND DRIVE ALONG AS STATED IN ROUTE 2 ABOVE TO THE DESTINATION POINTS.

FROM PICK-UP NUMBER 68A IN DURBAN DRIVE BACKWARDS AS STATED IN THE REVERSE ROUTE 2 ABOVE THEN FOLLOW THE DIRECTION AS GIVEN IN ROUTE 4 BACK TO ALL THE PICK-UP POINTS.



LGKZNG33-2022-NOV **REGION: ALL**

22067421004R10055280 - MKHUNYA TO DURBAN

FROM PICK-UP POINTS IN SETTLEMENTS SUCH AS VISHAVISHA, MOSHANA, CHIBINI TAXI RANK ETC., DRIVE ALONG MARKED AND UNMARKED ROADS SUCH AS D965, D970, D1101, ETC PROCEED ALONG INTO RAD NUMBER P77 THEN DRIVE ALONG AS STATED IN ROUTE 2 ABOVE TO THE DESTINATION POINT.

REVERSE ROUTE:
FROM RANK NUMBER 68A IN DURBAN DRIVE BACKWARDS AS STATED IN THE REVERSE ROUTE2 ABOVE THEN PROCEED BACK TO THE DIFFERENT
PICK-UP POINTS MENTIONED TO THE DESTINATION POINTS.



LGKZNG33-2022-NOV

REGION: ALL

Application Number: APP0145907

Applicant: HL MKHIZE 3) ID NO. 5009245271081
Association: NOT AVAILABLE

Existing Licence Holder: NOT APPLICABLE 5)

ID NO. NOT APPLICABLE

Type of application: NEW OPERATING LICENCE 7)

Vehicle Type: OTHER 9)

Region: ETHEKWENI AND ILEMBE 11)

2) Gazette Number: LGKZNG33-2022-NOV

4) Applicant Address: **B261 BUFFELSDRAAI AREA** VERULAM

Existing Licence Holder Address: NOT APPLICABLE 6)

Operating Licence Number: NOTAVAILABLE 8)

1 X 0 (SEATED) 10)

12.1

KZPRERC2889983 - SCHOLARS AND THEIR PERSONAL EFFECTS:
HOUSE NO.B261 BUFFELSDRAAI AREA TO LIHLITHEMBA TECHNICAL HIGH SCHOOL
THE VEHICLE STARTS AT HOME HOUSE NO.B261 BUFFELSDRAAI AREA WITH 3 LEARNERS TURN RIGHT TO BUFFELS DRIVE PROCEED STRAIGHT
TURN LEFT TO M27 PROCEED STRAIGHT TO JOIN MAIN ROAD TURN LEFT PROCEED STRAIGHT PICK UP 4 LEARNERS AT HOUSE NO.C101 PROCEED
STRAIGHT PICK UP 4 LEARNERS AT HOUSE NO.C109 PROCEED STRAIGHT TO PICK UP 4 LEARNERS AT HOUSE NO.C111 PROCEED TURN RIGHT TO
M27 PROCEED STRAIGHT PROCEED STRAIGHT PASS SHIELD STAR HYPER POWERSAVE PROCEED STRAIGHT PASS SHOLO COTTAGES PROCEED TO
JOIN OLD INANDA ROAD PROCEED STRAIGHT PASS ACACIA PRIMARY SCHOOL PROCEED STRAIGHT TO JOIN VINCENT DICKENSON ROAD PROCEED
STRAIGHT PASS SUNFIELD HOME SCHOOL PROCEED STRAIGHT TO JOIN P100 NDWEDWE MAIN ROAD PROCEED TURN LEFT PROCEED AND REACH
SISEBENZILE SECONDARY SCHOOL AND DROP OFF 6 LEARNERS TURN LEFT TO P100 NDWEDWE MAIN ROAD PROCEED STRAIGHT TURN LEFT
PROCEED AND REACH LIHLITHEMBA TECHNICAL HIGH SCHOOL AND DROP OFF 9 LEARNERS.
I THEN PARK THE VEHICLE NEXT TO SCHOOL AND WAIT FOR SCHOOL DEPARTURE AND I USE THE SAME ROUTE TO DROP OFF ALL LEARNERS AT
THEIR RESPECTIVE HOMES.



LGKZNG33-2022-NOV

REGION: ALL

Application Number: APP0145923

Applicant: SB HLELA 3) ID NO. 7301105657089 Association: NOT AVAILABLE

Existing Licence Holder: NOT APPLICABLE 5)

ID NO. NOT APPLICABLE

Type of application: NEW OPERATING LICENCE 7)

Vehicle Type: OTHER 9)

Region: ETHEKWENI AND ILEMBE 11)

2) Gazette Number: LGKZNG33-2022-NOV

4) **Applicant Address:** 10867 REDCLIFF AREA VERULAM

Existing Licence Holder Address: NOT APPLICABLE 6)

Operating Licence Number: NOTAVAILABLE 8)

1 X 0 (SEATED) 10)

KZPRERC2890228 - SCHOLARS AND THEIR PERSONAL EFFECTS:
HOUSE NO. 10867 REDCLIFFE AREA TO UMHLOTI PRIMARY SCHOOL
THE VEHICLE STARTS AT HOME HOUSE NO. 10867 REDCLIFFE AREA TURN LEFT TO BEGONIA DRIVE PROCEED STRAIGHT TURN LEFT TO VALLEY
VIEW DRIVE PICK UP 4 LEARNERS AT HOUSE NO. 10640 PROCEED STRAIGHT PICK UP 4 LEARNERS AT HOUSE NO. 10646 PROCEED PICK UP 4
LEARNERS AT HOUSE NO. 10649 TURN RIGHT TO REDCLIFFE DRIVE PROCEED STRAIGHT AND PICK UP 3 LEARNERS AT HOUSE NO. 10652 U-TURN TO
BEGONIA DRIVE PROCEED STRAIGHT PASS HUSTLE AND FLOW CUSTOMS PROCEED STRAIGHT TURN RIGHT TO TODD STREET PROCEED STRAIGHT
PASS THE OAKS FARM STALL PROCEED STRAIGHT TURN LEFT TO GARDEN STREET PROCEED STRAIGHT TURN LEFT TO OLD MAIN ROAD TURN
RIGHT TO VINCENT DICKENSON ROAD PROCEED STRAIGHT TURN RIGHT TO MR99 ROUTE PROCEED TURN RIGHT TO BARRS FLAT ROAD PASS
BARRS PUBLIC PARK PROCEED STRAIGHT AND REACH UMHLOTI PRIMARY SCHOOL AND DROP OFF ALL LEARNERS.
I THEN PARK THE VEHICLE NEXT TO SCHOOL AND WAIT FOR SCHOOL DEPARTURE AND I USE THE SAME ROUTE TO DROP OFF ALL LEARNERS. 12.1



LGKZNG33-2022-NOV

REGION: ALL

Application Number: APP0145931

Applicant: SB HLELA 3) ID NO. 7301105657089 Association: NOT AVAILABLE

Existing Licence Holder: NOT APPLICABLE 5)

ID NO. NOT APPLICABLE

Type of application: NEW OPERATING LICENCE 7)

Vehicle Type: OTHER 9)

Region: ETHEKWENI AND ILEMBE 11)

2) Gazette Number: LGKZNG33-2022-NOV

4) **Applicant Address:** 10867 REDCLIFF AREA VERULAM

Existing Licence Holder Address: NOT APPLICABLE 6)

Operating Licence Number: NOTAVAILABLE 8)

1 X 0 (SEATED) 10)

12.1

KZPRERC2890326 - SCHOLARS AND THEIR PERSONAL EFFECTS:
NO.10867 REDCLIFFE AREA TO UMHLOTI PRIMARY SCHOOL
THE VEHICLE STARTS AT HOME HOUSE NO.10867 REDCLIFFE AREA WITH 4 LEARNERS TURN LEFT TO BEGONIA DRIVE PROCEED STRAIGHT TURN
LEFT TO VALLEY VIEW DRIVE PICK UP 4 LEARNERS AT HOUSE NO.10680 PROCEED STRAIGHT PICK UP 4 LEARNERS AT HOUSE NO.10686 TURN RIGHT
TO REDCLIFFE DRIVE PROCEED STRAIGHT AND PICK UP 3 LEARNERS AT HOUSE NO.10695 U-TURN TO BEGONIA DRIVE PROCEED STRAIGHT PASS
HUSTLE AND FLOW CUSTOMS PROCEED STRAIGHT TURN RIGHT TO TODD STREET PROCEED STRAIGHT PASS THE OAKS FARM STALL PROCEED
STRAIGHT TURN LEFT TO GARDEN STREET PROCEED STRAIGHT TURN LEFT TO OLD MAIN ROAD TURN RIGHT TO VINCENT DICKENSON ROAD
PROCEED STRAIGHT TURN RIGHT TO MR99 ROUTE PROCEED TURN RIGHT TO BARRS FLAT ROAD PASS BARRS PUBLIC PARK PROCEED STRAIGHT
AND REACH UMHLOTI PRIMARY SCHOOL AND DROP OFF ALL LEARNERS.

I THEN PARK THE VEHICLE NEXT TO SCHOOL AND WAIT FOR SCHOOL DEPARTURE AND I USE THE SAME ROUTE TO DROP OFF ALL LEARNERS.

This gazette is also available free online at www.gpwonline.co.za



LGKZNG33-2022-NOV

REGION: ALL

Application Number: APP0145934

Applicant: R NUNDHLAL 3) ID NO. 6502035187086 Association: NOT AVAILABLE

Existing Licence Holder: NOT APPLICABLE ID NO. NOT APPLICABLE 5)

Type of application: NEW OPERATING LICENCE 7)

Vehicle Type: OTHER 9)

Region: ETHEKWENI AND ILEMBE 11)

2) Gazette Number: LGKZNG33-2022-NOV

4) **Applicant Address:** 8 CALENDULA CRESCENT BUFFELSDALE TONGAAT 4399

Existing Licence Holder Address: NOT APPLICABLE 6)

Operating Licence Number: NOTAVAILABLE 8)

1 X 0 (SEATED) 10)

KZPRERC2891894 - SCHOLARS AND THEIR PERSONAL EFFECTS: 12.1

KZPRERC2891894 - SCHOLARS AND THEIR PERSONAL EFFECTS:
HOUSE NO.8 CALENDULA CRESCENT TO SEATIDES COMBINED SCHOOL
THE VEHICLE STARTS AT HOME HOUSE NO.8 CALENDULA CRESCENT TURN LEFT TO DUN ROAD PROCEED STRAIGHT TURN LEFT TO WADAI ROAD
PROCEED STRAIGHT PICK UP 4 LEARNERS AT HOUSE NO.18 PROCEED STRAIGHT PICK UP 4 LEARNERS AT HOUSE NO.25 PROCEED STRAIGHT TURN
LEFT CHURCH STREET PROCEED STRAIGHT PICK UP 3 LEARNERS AT HOUSE NO.31 PROCEED AND PICK UP 3 LEARNERS AT HOUSE NO.39 PROCEED
AND JOIN WATSON HIGHWAY PROCEED STRAIGHT PROCEED TURN LEFT TO HIGH STREET PROCEED STRAIGHT PASS TONGAAT PRIMARY SCHOOL
PROCEED STRAIGHT TURN RIGHT TO GENAZZANO ROAD PROCEED STRAIGHT TURN LEFT TO LOCUS STREET PROCEED STRAIGHT TURN LEFT AND
REACH SEATIDES COMBINED SCHOOL AND DROP OFF ALL LEARNERS.
THEN RETURN HOME AND WAIT FOR SCHOOL DEPARTURE AND I USE THE SAME ROUTE TO DROP OFF ALL LEARNERS AT THEIR RESPECTIVE
HOMES

HOMES.



LGKZNG33-2022-NOV

REGION: ALL

Application Number: APP0145963

Applicant: EK NGCOBO 3) ID NO. 7109205509088 Association: NOT AVAILABLE

Existing Licence Holder: NOT APPLICABLE **ID NO.** NOT APPLICABLE 5)

Type of application: NEW OPERATING LICENCE 7)

Vehicle Type: OTHER 9)

Region: ETHEKWENI AND ILEMBE 11)

2) Gazette Number: LGKZNG33-2022-NOV

4) Applicant Address: 153 COTTONLANDS

VERULAM 4340

Existing Licence Holder Address: NOT APPLICABLE

Operating Licence Number: NOTAVAILABLE

1 X 0 (SEATED) 10)

12.1 KZPRERC2890473 - SCHOLARS AND THEIR PERSONAL EFFECTS:

KZPHEHCZ890473 - SCHOLARS AND I HEIR PERSONAL EFFECTS:
KWA NGCOBO 153 COTTONLANDS AREA TO OAKFORD PRIMARY SCHOOL
THE VEHICLE STARTS AT HOME KWA NGCOBO 153 COTTONLANDS AREA TURN LEFT TO 83699 TRACK PROCEED STRAIGHT TURN LEFT TO 83704
PROCEED PICK UP 4 LEARNERS AT HOUSE NO.817 PROCEED STRAIGHT PICK UP 4 LEARNERS AT HOUSE NO.819 PROCEED STRAIGHT TURN LEFT TO
83706 TRACK PROCEED PICK UP 4 LEARNERS AT HOUSE NO.820 PROCEED AND PICK UP 4 LEARNERS AT HOUSE NO.832 U-TURN TO 83699 TURN
LEFT TO P239 PROCEED STRAIGHT TURN RIGHT TO HAZELMERE DRIVE PASS EMAZUNGWINI ACCOMMODATION PROCEED TURN LEFT TO QUARRY
ROAD TURN RIGHT TO OAKFIELD PRIORY STREET PROCEED TURN RIGHT PROCEED STRAIGHT AND REACH OAKFORD PRIMARY SCHOOL AND DROP

6)

8)

OFF ALL LEARNERS.

I THEN RETURN HOME AND WAIT FOR SCHOOL DEPARTURE AND I USE THE SAME ROUTE TO DROP OFF ALL LEARNERS AT THEIR RESPECTIVE HOMES.



LGKZNG33-2022-NOV

REGION: ALL

Applicant: □ IKHWEZI BUS SERVICE (PTY) LTD ID NO. 1957/001045/07
Association: NOT AVAILABLE 3)

Existing Licence Holder: NOT APPLICABLE **ID NO.** NOT APPLICABLE 5)

Type of application: NEW OPERATING LICENCE 7)

Vehicle Type: BUS 9)

12.1

Region: UMGUNGUNDLOVU 11)

Gazette Number: LGKZNG33-2022-NOV 2)

Applicant Address: 231 ROYSTON ROAD WILLOWTON 4) PIETERMARITZBURG 3201

Existing Licence Holder Address: NOT APPLICABLE 6)

Operating Licence Number: NOTAVAILABLE 8)

1 X 65 (SEATED) + 15 (STANDING) 10)

KZPRERC2891698 - CHARTER SERVICE AND THEIR PERSONAL EFFECTS: FROM 231 ROYSTON ROAD IN PIETERMARITZBURG TO PRE-ARRANGED PICK-UP POINTS WITHIN THE PROVINCE OF KWAZULU NATAL AND RETURN.



LGKZNG33-2022-NOV

REGION: ALL

Application Number: APP0146078 1)

Applicant: FD KHUZWAYO 3) ID NO. 5609280748081

Association: CLERMONT AND KWADABEKA TAXI OWNERS ASS.

Existing Licence Holder: PV KHUZWAYO 5)

ID NO. 4709215539083

Gazette Number: LGKZNG33-2022-NOV 2)

4) Applicant Address: 23 BERKSHIRE DRIVE NEW GERMANY

Existing Licence Holder Address: 6)

23 BEKSHER DRIVE NEW GERMANY KWAZULU-NATAL

Type of application: RENEWAL AND DECEASED TRANSFER 7)

Vehicle Type: MINIBUS 9) Region: DURBAN WEST 11)

Operating Licence Number: LGKZN1503001544 8)

1 X 15 (SEATED) + 0 (STANDING) 10)

12.1 2206PB2206RK00048116 - CLERMONT TO PINETOWN

FROM CLERMONT TAXI RANK TURN RIGHT INTO CLERMONT ROAD JOIN POSSELT ROAD JOIN SHEPSTONE ROAD, TURN RIGHT INTO CROMPTON STREET, TURN RIGHT INTO UNION LANE, TURN LEFT INTO GLENUGIE ROAD JOIN MOODIE, TURN RIGHT INTO HILL STREET INTO HILL STREET TAXI RANK AND RETURN WITH HILL STREET TURN LEFT INTO MOODIE STREET JOIN GLENUGIE ROAD TURN RIGHT INTO LAUGHT STREET, TURN LEFT INTO CROMPTON STREET, TURN LEFT INTO SHEPSTONE ROAD JOIN POLSSELT ROAD CLERMONT ROAD JOIN CLERMONT ROAD TURN RIGHT INTO NORTH TO CLERMONT TAXI RANK.

12.2 2206PB2206R400048117 - CLERMONT TO WESTMEAD

FROM CLERMONT TAXI RANK TURN RIGHT INTO CLERMONT ROAD JOIN POSSELT ROAD SHEPSTONE ROAD, TURN RIGHT INTO CROMPTON STREET TURN RIGHT INTO LAUGHT STREET TURN LEFT INTO GLENUGIE ROAD, TURN LEFT INTO OLD MAIN ROAD, JOIN RICHMOND ROAD, TURN RIGHT INTO TRAFFORD ROAD JOIN GOODWOOD ROAD, TURN LEFT INTO MAHOGANY ROAD A TO A DESIGNATED TAXI STOP AND RETURN ALONG THE SAME ROUTE TO CLERMONT TAXI RANK. (II)CLERMONT TO WESTMEAD/ METROFILE AND RETURN FROM CLERMONT TAXI RANK TURN RIGHT INTO CLERMONT ROAD JOIN POSSELT ROAD JOIN SHEPSTONE ROAD TURN RIGHT INTO CROMPTON STREET TURN RIGHT INTO LAUGHT STREET TURN LEFT INTO GLENUGIE ROAD TURN RIGHT INTO OLD MAIN ROAD JOIN RICHMOND ROAD TURN RIGHT INTO TRAFFORD ROAD JOIN HILLCLIMB ROAD TO MONZA ROAD TO A DESIGNATED TAXI STOP AND RETURN TO CLERMONT TAXI RANK ALONG THE SAME ROUTE. (III) CLERMONT TO WESTMEAD/BAKERY AND RETURN FROM CLERMONT TAXI RANK TURN RIGHT INTO CLERMONT ROAD JOIN POSSELT ROAD JOIN SHEPSTONE ROAD TURN RIGHT INTO CROMPTON STREET TURN RIGHT INTO LAUGHT STREET TURN LEFT INTO GLENUGIE ROAD TURN RIGHT INTO OLD MAIN ROAD JOIN RICHMOND ROAD TURN RIGHT INTO ALEXANDER ROAD TURN LEFT TO MALCOLM ROAD TURN RIGHT INTO CIRCUIT ROAD TURN RIGHT INTO CLERMONT TAXI RANK.

12.3 21004R2206RK00048118 - CLERMONT TO DURBAN

> FROM CLERMONT TAXI RANK TURN RIGHT INTO CLERMONT ROAD, JOIN POSSELT ROAD, TURN LEFT INTO OTTO VOLEK ROAD JOIN STAPLETON ROAD, TURN RIGHT INTO M13 JOIN N3, WESTERN FREE WAY, TURN RIGHT INTO GREY STREET, TURN LEFT INTO WEST STREET, TURN LEFT INTO PINE STREET, TURN RIGHT INTO RISES STREET, TURN LEFT INTO LEOPOLD STREET, JOIN MARKET STREET, UNIVERSITY AVENUE TURN RIGHT INTO RANK NO.231 WARWICK AVENUE AND RETURN WITH WARWICK AVENUE, TURN LEFT INTO CANNONGATE ROAD ONTO N3 OFF RAMP AND USE SAME ROUTE TO CLERMONT TAXI RANK.

12.4 2206PC21004B00048108 - KWADABEKA TO DURBAN

> FROM KWADABEKA A TAXI RANK, PASSING KK HOSTEL TURN LEFT INTO NORTH ROAD, TURN RIGHT INTO 3RD AVENUE JOIN DINKELMAN ROAD, JOINING OTTO VOLEK ROAD, JOIN STAPLETON ROAD, JOIN M13, JOIN N3 TURN RIGHT INTO WESTERN FREEWAY, TURN RIGHT INTO GREY STREET TURN LEFT INTO WEST STREET, TURN LEFT INTO WEST STREET, TURN LEFT INTO WEST STREET, TURN LEFT INTO LEOPOLD STREET, TO CITY MARKET, UNIVERSITY AVENUE TURN RIGHT INTO RANK NO. 231 WARWICK AVENUE AND RETURN WITH WARWICK AVENUE TURN LEFT INTO CANNONGATE ROAD ALONG N3 OFF RAMP AND USING THE SAME ROUTE IN THE OPPOSITE DIRECTION AND PROCEED TO KWA-DABEKA "A" TAXI RANK

2206PB21004R00048115 - CLERMONT TO DURBAN 12.5

FROM CLERMONT TAXI RANK TURN RIGHT INTO CLERMONT ROAD TURN LEFT INTO OTTO VOLEK ROAD JOIN STAPLETON ROAD, TURN RIGHT INTO M13 JOIN N3, WESTERN FREE WAY TURN RIGHT INTO GREY STREET TURN LEFT INTO WEST STREET TURN LEFT INTO HIGHT INTO RUSSEL STREET, TURN LEFT INTO LEOPOLD, JOIN MARKET STREET, UNIVERSITY AVENUE TURN RIGHT INTO RANK NO. 231 WARWICK AVENUE AND RETURN WITH WARWICK AVENUE TURN LEFT INTO CANNONGATE ROAD INTO N3 OFF RAMP AND USE SAME ROUTE TO CLERMONT TAXI RANK.

12.6

21004R2206P900048121 - CONDITIONS
GENERAL CONDITIONS APPLICABLE TO ALL ROUTES:
1).PASSENGERS MAY BE PICKED UP AND/OR SET DOWN ONLY AT DESIGNATED TAXI RANKS OR TAXI STOPS,WHICH SHALL EXCLUDE BUS STOPS. 2) ON THE INBOUND TRIP TO DURBAN, NO PASSENGERS MAY BE PICKED UPEN ROUTE FROM ENTERING THE N3, UNTIL REACHING UNIVERSITY AVENUE TAXI RANK NO.231
3) ON THE TRIP TO MOLWENI WYEBANK, NO PASSENGERS MAY BE SET DOWN UNTIL REACHING M13.

4) ENTRY OR RANKING ON PRIVATE PROPERTY IS NOT PERMITTED WITHOUT THE WRITTEN PERMISSION OF THE LANDLORD, A COPY OF WHICH MUST BE SUPPLIED TO THE BOARD.
5) WITHOUT HAVING ENTERED INTO AN AGREEMENT WITH OTHER OPERATORS ON A COMMON ROUTE, AS CONTEMPLATED BY SECTION 88(2) OF

ACT 2000, THE PICKING UP OR SETTING OF PASSENGERS ON SUCH AGREEMENT MUST BE SUPPLIED TO THE BOARD.
6) AT RANKS, WHETHER ON-STREET OR OFF-STREET, ONLY THE TAXIS THAT CAN BE ACCOMADATED IN THE DEMARCATED AREA MAY OCCUPY THE RANK. EXCESS VEHICLES MUST HOLD ELSEWHERE.

RANK, EXCESS VEHICLES MUST HOLD ELSEWHERE.
7) RANK PERMITS OR LETTERS OF AUTHORITY MUST BE PRODUCED IN RESPECT OF ALL RANKS IN MUNICIPAL AREAS, IN PARTICULAR MAJOR
TOWNS AND CITIES AND IN PARTICULAR INTER-PROVINCIAL DESTINATIONS.
8) THE ALLOCATION OF ANY ROUTE OR PORTION OF ROUTE IS SUBJECT TO THE CONDITION THAT IT HAS BEEN APPROVED AND ALLOCATED IN
GOOD FAITH AND THAT SUCH ROUTE WILL BE INVALID SHOULD IT TRANSPIRE THAT THE ROUTE OR PORTION THERE OF WILL, OR HAS CAUSED
CONFLICT DUE TO IT HAVING BEEN APPROVED BASED ON INCORRECT OR FALSE INFORMATION SUPPLIED TO THE BOARD OR AS RESULT OF AN
ERROR.IN SUCH INSTANCE THE OPERATING LICENCE MUST BE RETURNED TO THE BOARD FOR CORRECTION.
9) THE VEHICLE MUST BE COVERED BY MOTOR VEHICLE INSURANCE AS WELL AS PERSONAL LIABILITY INSURANCE.

12.7 2206LS2206RK00050252 - DURBAN TO PINETOWN

FROM RANK NO. 231 TAKING CANNONGATE ROAD OFF-RAMP, JOIN N3, TO JOIN M13 TO JOIN UNDERWOOD ROAD TURN INTO CAVERSHAME TURN LEFT INTO RAILWAY STREET TURN LEFT INTO HILL STREET AND INTO HILL STREET TAXI RANK AND RETURN ALONG THE SAME ROUTE IN REVERSE



LGKZNG33-2022-NOV

REGION: ALL

12.8 2206LS2206P900050254 - DURBAN TO WESTVILLE PRISON

FROM UNIVERSITY AVENUE TAXI RANK INTO WARWICK AVENUE, LEFT INTO CANNONGATE ROAD, INTO WESTERN FREEWAY (N3) LEFT INTO OFF-RAMP TO SPINE ROAD ALONG SPINE ROAD, RIGHT INTO SPINE ROAD EXT. LEADING TO THE WESTVILLE PRISON. FROM WESTVILLE PRISON TURN LEFT INTO SPINE ROAD, TURN TO N3, JOIN WESTERN FREE WAY, TURN RIGHT TO MARKET STREET, UNIVERSITY AVENUE TURN RIGHT TO RANK NO.231 WARWICK AVENUE.

12.9 2206PC21004R00048109 - KWADABEKA A TO DURBAN

FROM KWADABEKA A TAXI RANK, PASSING KK HOSTEL TURN LEFT INTO NORTH ROAD, TURN RIGHT INTO 3RD AVENUE JOIN DINKELMAN ROAD, JOINING OTTO VOLEK ROAD, JOIN STAPLETON ROAD, JOIN M13, JOIN N3 TURN RIGHT INTO WESTERN FREEWAY, TURN RIGHT INTO GREY STREET TURN LEFT INTO WEST STREET, TURN LEFT INTO HEFT INTO WEST STREET, TURN LEFT INTO ALIWAL STREET, TURN LEFT INTO PINE STREET, TURN RIGHT INTO RUSSEL STREET, TURN LEFT INTO LEOPOLD STREET, TO CITY MARKET, UNIVERSITY AVENUE TURN RIGHT INTO RANK NO. 231 WARWICK AVENUE AND RETURN WITH WARWICK AVENUE TURN LEFT INTO CANNONGATE ROAD ALONG N3 OFF RAMP AND USING THE SAME ROUTE IN THE OPPOSITE DIRECTION AND PROCEED TO KWA-DABEKA "A" TAXI RANK.

12.10 21004R2206RK00048119 - CLERMONT TO PINETOWN

FROM CLERMONT TAXI RANK TURN RIGHT INTO CLERMONT ROAD JOIN POSSELT ROAD JOIN SHEPSTONE ROAD, TURN RIGHT INTO CROMPTON STREET, TURN RIGHT INTO UNION LANE, TURN LEFT INTO GLENUGIE ROAD JOIN MOODIE STREET, TURN RIGHT INTO HILL STREET INTO HILL STREET TAXI RANK.

RETURN

FROM HILL STREET TURN LEFT INTO MOODIE STREET JOIN GLENUGIE ROAD, TURN RIGHT INTO LAUTH STREET, TURN LEFT INTO CROMPTON STREET, TURN LEFT INTO SHEPSTONE ROAD JOIN POSSELT ROAD JOIN CLERMONT ROAD TURN RIGHT INTO NORTH ROAD TO CLERMONT TAXI RANK.

12.11 21004R2206P900048120 - CLERMONT TO WESTMEAD

FROM CLERMONT TAXI RANK TURN INTO CLERMONT ROAD JOIN POSSELT ROAD JOIN SHEPSTONE ROAD, TURN RIGHT INTO CROMPTON STREET, TURN RIGHT INTO LAUGHT STREET, TURN LEFT INTO GLENUGIE ROAD, TURN LEFT INTO OLD MAIN ROAD, JOIN RICHMOND ROAD, TURN RIGHT INTO TRAFFORD ROAD JOIN GOODWOOD ROAD, TURN LEFT INTO MAHOGANY ROAD A TO A DESIGNATED TAXI STOP AND RETURN ALONG THE SAME ROUTE TO CLERMONT TAXI RANK.

FROM CLERMONT TAXI RANK TURN RIGHT INTO CLERMONT ROAD JOIN POSSELT ROAD JOIN SHEPSTONE ROAD, TURN RIGHT INTO CROMPTON STREET, TURN RIGHT INTO LAUTH STREET, TURN LEFT INTO GLENUGIE ROAD, TURN RIGHT INTO OLD MAIN ROAD JOIN RICHMOND ROAD, TURN RIGHT INTO TRAFFORD ROAD JOIN HILLCLIMB ROAD TO MONZA TO A DESIGNATED TAXI STOP AND RETURN TO CLERMONT TAXI RANK ALONG THE SAME ROUTE.

FROM CLERMONT TAXI RANK TURN RIGHT INTO CLERMONT ROAD JOIN POSSELT ROAD SHEPSTONE ROAD, TURN RIGHT INTO CROMPTON STREET, TURN RIGHT INTO LAUTH STREET, TURN LEFT INTO GLENUGIE ROAD TURN RIGHT INTO OLD MAIN ROAD JOIN RICHMOND ROAD, TURN RIGHT INTO ALEXANDER ROAD, TURN LEFT TO MALCOLM ROAD, TURN LIGHT INTO CIRCUIT ROAD, TURN RIGHT INTO CLARK ROAD, TURN LEFT INTO ALEXANDER ROAD TO A DESIGNATED TAXI STOP AND RETURN ALONG THE SAME ROUTE TO CLERMONT TAXI RANK.

2)

4)

8)



GAZETTE

LGKZNG33-2022-NOV

REGION: ALL

Gazette Number: LGKZNG33-2022-NOV

Operating Licence Number: LGKZN0401000194

Application Number: APP0146128 1)

Applicant: ☐ RSV TRUCK AND BUS CC 3)

ID NO. 2008/204271/23
Association: NOT AVAILABLE

Existing Licence Holder: NOT APPLICABLE **ID NO.** NOT APPLICABLE 5)

4034 **Existing Licence Holder Address:** 6)

NOT APPLICABLE

P.O. BOX 76483 MARBLERAY **DURBAN**

Applicant Address:

Type of application: NEW OPERATING LICENCE 7)

Vehicle Type: BUS 9)

11)

1 X 80 (SEATED) + 25 (STANDING)

10)

KZPRERC2758761 - VARIOUS BUS ROUTE RSV TRUCK AND BUS 12.1

EXISTING ROUTES - COMMERCIAL - POINT HIPPOMERE

Region: ETHEKWENI AND ILEMBE

INWARD JOURNEY

THE TERMINUS AT KENNEDY ROAD, CLARE ESTATE, THEN ALONG KENNEDY ROAD, LEFT INTO UMGENI ROAD, MAIN ROAD 444 (R628) FREEWAY INTO QUARRY ROAD WEST, CLARE ROAD, RANDLES ROAD, INTO BRICKFIELD ROAD, JAN SMUTHS HIGHWAY, WESTRIDGE OVER PASS BRIDGE, RAMSAY AVENUE, BEREA ROAD NORTH, OLD DUTCH ROAD, ALICE STREET, CATO STREET, WINDER STREET, POINT ROAD TO TERMINUS AT SIGNAL ROAD. ALTERNATE:

1. ALICE STREET, RIGHT INTO GREY STREET ALONG GREY STREET LEFT INTO COMMERCIAL ROAD LEFT INTO FIELD STREET RIGHT INTO SOLDIERS WAYS BUS RANK.

2. ALICE STREET INTO SOLDIERS WAY RIGHT INTO QUEEN STREET INTO RUSSEL STREET INTO LOEOPLOD STREET, MARKET ROAD, CANNONGATE

FROM TERMINAL POINT AT THE END OF POINT ROAD NEAR SIGNAL ROAD THEN ALONG POINT ROAD, BAY TERRACE, VICTORIA EMBANKMENT, STANGER STREET SOMTSEU ROAD, NMR AVENUE, WALNUT ROAD, ORDNANCE ROAD, SOLDIERS WAY(ALTERNATE STANGER STREET, ORDNANCE ROAD SOLDIERS WAY) INTO SOLDIERS WAY BUS RANK THEN FIELD STREET, LEOPOLD STREET (ALTERNATE WARWICK AVENUE, VICTORIA BUS TERMINUS CANONGATE ROAD, WESTERN FREEWAY, GLIDE OFF WESTERN FREEWAY ON TO GARTH ROAD, WATERFALL ROAD, RANDLES ROAD, CLARE ROAD TO TERMINUS AT KENNEDY ROAD SPENCER ROAD

INWARD JOURNEY:
THE TERMINUS AT O'FLAHERTY ROAD, CLARE ROAD, RANDLES ROAD, GLIDE INTO FREEWAY, FREEWAY THEN GLIDE OFF FREEWAY ONTO RAMSAY
AVENUE, BEREA NORTH ROAD, OLD DUTCH ROAD, ALICE STREET, THEN ALICE STREET, OLD FORT ROAD, SOLDIERS WAY, INTO SOLDIERS WAY,
INTO SOLDIERS WAY BUS RANK THEN PRINCE EDWARD STREET, SOLDIERS WAY, COMMERCIAL ROAD, PRINCE ALFRED STREET, CATO STREET, WINDER STREET, POINT ROAD TO AUTHORISED TERMINUS AT END OF POINT ROAD NEAR SIGNAL ROAD. OUTWARD JOURNEY:

THE TERMINAL POINT AT END OF POINT ROAD NEAR SIGNAL ROAD, THEN ALONG POINT ROAD, BAY TERRACE, VICTORIA EMBANKMENT, STANGER STREET, SOMTSEU ROAD, NMR AVENUE, WALNUT ROAD, ORDNANCE ROAD, SOLDIERS WAY.
ALTERNATELY:

STANGER STREET, ORDNANCE BOAD, SOLDIERS WAY INTO SOLDIERS WAY BUS BAND THEN FIELD STREET, LEOPOLD STREET, WARWICK AVENUE VICTORIA BUS TERMINUS, CANONGATE ROAD, WESTERN FREEWAY GLIDE OFF WESTERN FREEWAY ONTO GARTH ROAD, WATERFALL ROAD, RANDLES ROAD, CLARE ROAD, SPENCER ROAD, QUARRY ROAD WEST, O'FLAHERTY ROAD TERMINUS. ALPINE ROAD

ALPINE HOAD.

INWARD JOURNEY:

THE TERMINUS AT EAST SIDE OF ALPINE ROAD NEAR EAST JUNCTION WITH QUARRY ROAD EAST, THEN ALONG ALPINE ROAD, BRICKFIELD ROAD, RANDLES ROAD GLIDE INTO FREEWAY, FREEWAY, GLIDE OFF FREEWAY ONTO RAMSAY AVENUE, BEREA ROAD NORTH, OLD DUTCH ROAD, ALICE STREET, THEN ALICE STREET, OLD FORT ROAD, SOLDIERS WY, INTO SOLDIERS WAY BUS RANK, THEN PRINCE EDWARD STREET, SOLDIERS WAY, COMMERCIAL ROAD, PRINCE ALFRED STREET, WINDER STREET, POINT ROAD TO AUTHORISED TERMINUS AT THE END OF POINT ROAD NEAR

COMMERCIAL ROAD, PRINCE ALFRED STREET, WINDER STREET, POINT ROAD TO AUTHORISED TERMINUS AT THE END OF POINT ROAD NEAR SIGNAL ROAD.

OUTWARD JOURNEY:

THE TERMINAL POINT AT THE END OF POINT ROAD NEAR SIGNAL ROAD ALONG POINT ROAD, BAY TERRACE, VICTORIA EMBANKMENT, STANGER STREET, ORDNANCE ROAD, SOLDIERS WAY BUS RANK, FIELD STREET, LEOPOLD STREET, MARKET ROAD, CANONGATE ROAD, BEREA ROAD SOUTH, JAN SMUTS HIGHWAY, BRICKFIELD ROAD, ALPINE ROAD, ACROSS WINGEN! ROAD INTO INTERSITE AVENUE, LEFT INTO ROYAL PALM AVENUE LEFT INTO HORDEN ROAD (OPPOSITE MAKRO) RIGHT INTO ALPINE ROAD.

THE TERMINAL POINT AT THE END OF POINT ROAD NEAR SIGNAL ROAD THEM ALONG POINT ROAD, BAY TERRACE, VICTORIA EMBANKMENT,

STANGER STREET, SOMTSEU ROAD, NMR AVENUE, WALNUT ROAD, ORDNANCE ROAD, SOLDIERS WAY ALTERNATIVELY:

STANGER STREET, ORDNANCE ROAD, SOLDIERS WAY INTO SOLDIERS WAY BUS RANK, THEN FIELD STREET, LEOPOLD STREET.

WARWICK AVENUE, VICTORIA BUS TERMINUS, CANONGATE ROAD, WESTERN FREEWAY, GLIDE OFF WESTERN FREEWAY ONTO BRICKFIELD ROAD, ALPINE ROAD, QUARRY ROAD EAST TERMINUS AT ALPINE ROAD.

HARBOTTLE ROAD
INWARD JOURNEY:
THE TERMINUS AT HARBOTTLE ROAD, CENTRE STREET CORNER THEN ALONG HARBOTTLE ROAD, WEST ROAD, CRESCENT STREET, BRICKFIELD ROAD, RANDLES ROAD, GLIDE INTO FREEWAY, FREEWAY GLIDE OFF FREEWAY ONTO RAMSAY AVENUE, BEREA ROAD NORTH, OLD DUTCH ROAD, ALICE STREET, THEN ALICE STREET, OLD FORT ROAD, SOLDIERS WAY, INTO SOLIDERS WAY BUS RANK, THEN PRINCE EDWARD STREET, SOLDIERS WAY, COMMERCIAL ROAD, PRINCE ALFRED STREET, CATO STREET, WINDER STREET, POINT ROAD TO AUTHORISED TERMINUS AT THE END OF POINT ROAD NEAR SIGNAL ROAD.

OUTWARD JOURNEY:
FROM TERMINL POINT AT THE END OF POINT ROAD NEAR SIGNAL ROAD, THEN ALONG POINT ROAD, BAY TERRACE, VICTORIA AMBANKMENT,
STANGER STREET, SOMTSEU ROAD, NMR AVENUE, WALNUT ROAD, ORDNANCE ROAD, SOLDIERS WAY.

STANGER STREET, ORDNANCE STREET, SOLDIERS WAY, INTO SOLDIERS WAY BUS RANK, THEN FIELD STREET, LEOPOLD STREET.

ALTERNATIVELY: WARWICK AVENUE, VICTORIA BUS TERMINUS, CANONGATE ROAD, WESTERN FREEWAY GLIDE OFF WESTERN FREEWAY ONTO BRICKFILED ROAD, CRESCENT STREET, CENTRE STREET, HARBOTTLE ROAD TERMINUS.

1. THE SERVICES WILL BE ROTATED ON WEEKLY BALLOT. 2. RANK MANAGERS TO BE APPOINTED ON MUTUAL AGREEMENT BETWEEN BUS OPERATORS. 3. THERE SHALL BE A COMMUNAL TIME TABLE.

ROUTE: PALMIET ROAD/COMMERCIAL ROAD/POINT INWARD JOURNEY:

THE TERMINUS AT PALMIET ROAD, CLARE ESTATE, THEN ALONG PALMIET ROAD, RANDLES ROAD, GLIDE INTO FREEWAY, FREEWAY GLIDE OFF ONTO RAMSAY AVENUE, BEREA NORTH, OLD DUTCH ROAD, ALICE STREET, THEN ALICE STREET, OLD FORT ROAD, SOLDIERS WAY, INTO SOLDIERS WAY BUS RANK THEN PRINCE EDWARD STREET, SOLDIERS, COMMERCIAL ROAD, PRINCE ALFRED STREET, CATO STREET, WINDER STREET, POINT



LGKZNG33-2022-NOV

REGION: ALL

ROAD TO AUTHORISED TERMINUS AT THE END OF POINT ROAD NEAR SIGNAL ROAD.

OUTWARD JOURNEY:
FROM TERMINAL POINT AT THE END OF POINT ROAD NEAR SIGNAL ROAD, THEN ALONG POINT ROAD, BAY TERRACE, VICTORIA EMBANKMENT, STANGER STREET, SOMTSEU ROAD, NMR AVENUE, WALNUT ROAD, ORDNANCE ROAD, SOLDIERS WAY. AI TERNATEI Y

WARWICK AVENUE, VICTORIA BUS TERMINUS, VANNONGATE ROAD, WESTERN FREEWAY, GLIDE OFF WESTERN FREEWAY ONTO GARTH ROAD, WATERFALL ROAD, RANDLES ROAD, CLARE ROAD, PALMIET ROAD TERMINUS.

ALL SERVICES ARE TO BE ROTATED ON WEEKLY BALLOTS.
 RANK MANAGERS TO BE APPOINTED ON MUTUAL AGREEMENT BETWEEN BUS OPERATORS.

3. THERE SHALL BE A COMMUNAL TIME TABLE.

PERSONS WHO HAVE ORGANISED THEMSELVES INTO A GROUP AND THEIR PERSONAL EFFECTS.

FROM POINTS WITHIN A RADIUS OF 50 (FIFTY) KILOMETERS FROM DURBAN GENERAL POST OFFICE TO POINTS WITHIN AN AREA WITH A RADIUS OF 1420 (ONE THOUSAND FOUR HUNDRED AND TWENTY) KILOMETERS FROM DURBAN GENERAL POST OFFICE.

SUBJECT TO THE EXPLICITE CONDITION THAT THE CONVEYANCE OF SUCH GROUP OF PERSONS MAY ONLY BE UNDERTAKEN IF THE SAME GROUP UNDERTAKE THE FORWARD JOURNEY AND THE RETURN JOURNEY AS A PARTY FOR THE EXCLUSIVE MUTUAL PURPOSE TO ATTEND ONE OR MORE OF THE FOLLOWING OCCASIONS:-

(I) A WEDDING

(II) A FUNERAL

(III) A RELIGIOUS GATHERING

(IV) A SPORTS MEETING EITHER AS COMPETITORS OR AS SPECTATOR (V) A PICNIC OR ANY OTHER SIMILAR FORM OF ORGANISED AMUSEMENTS OR RECREATION.

RÓUTE

EXISTING ROUTE TO POINT ROAD/SOLDIERS WAY/VICTORIA TERMINUS

IIPPOMERE ROAD

INWARD JOURNEY

AVENUE, BEREA ROAD NORTH, OLD DUTCH ROAD, ALICE STREET, OLD FORT ROAD, PRINCE ALFRED STREET, WINDERS AND STREET, WINDER STREET, WINDER STREET, WINDER STREET, OLD FORT ROAD, PRINCE ALFRED STREET, CATO STREET, WINDER STREET, ALICE STREET, OLD FORT ROAD, PRINCE ALFRED STREET, CATO STREET, WINDER STREET, POINT ROAD TO AUTHORISED TERMINUS AT THE END OF POINT ROAD NEAR SIGNAL ROAD.

OUTWARD JOURNEY:
FROM TERMINAL POINT AT END OF POINT ROAD NEAR SIGNAL ROAD, BAY TERRACE, VICTORIA EMBANKMENT, STANGER

STREET, ORDNANCE ROAD, LEOPOLD STREET, WARWICK AVENUE, VICTORIA BUS RANK, CANNONGATE ROAD, ALTERNATE WESTERN FREEWAY, GLIDE OFF THE WESTERN FREEWAY, BEREA ROAD, BEREA ROAD SOUTH, JAN SMUTS HIGHWAY, BRICKFILED ROAD, GARTH ROAD, WATERFALL ROAD, RANDLES ROAD, CLARE ROAD TO THETERMINUS AT KENNEDY ROAD.

SPENCER ROAD
INWARD JOURNEY:
THE TERMINUS AT O'FLAHERTY ROAD, CLARE ROAD, RANDLES ROAD, BRICKFIELD ROAD, JUN SMUTS HIGHWAY, WESTRIDGE OVERPASS BRIDGE, RAMSAY AVENUE, BEREA ROAD NORTH, OLD DUTCH ROAD, ALICE STREET, OLD FORT ROAD, PRINCE ALFRED STREET, CATO STREET, WINDER STREET, POINT ROAD TO AUTHORISED TERMINUS AT END OF POINT ROAD NEAR SIGNAL ROAD.

OUTWARD JOURNEY:

FROM TERMINAL POINT AT END OF POINT ROAD NEAR SIGNAL ROAD ALONG POINT ROAD, BAY TERRACE, VICTORIA EMBANKMENT, STANGER STREET, ORDNANCE ROAD, LEOPOLD STREET, WARWICK AVENUE, VICTORIA BUS RANK, CANNONGATE ROAD ALTERNATIVE – WESTERN FREEWAY GLIDE OFF WESTERN FREEWAY, BEREA ROAD, BEREA ROAD SOUTH, JAN SMUTS HIGHWAY, BRICKFIELD ROAD, GARTH ROAD, WATERFALL ROAD, RANDLES ROAD, CLARE ROAD, SPENCER ROAD, QUARRY ROAD WEST, O'FLAHERTY TERMINUS.

HANDLES HOAD, CLARE HOAD, SPENCER HOAD, QUARRY HOAD WEST, O'FLAHERTY TERMINUS.
ALPINE ROAD
INWARD JOURNEY:
THE TERMINUS AT EAST SIDE OF ALPINE ROAD NEAR ITS JUNCTION WITH QUARRY ROAD EAST THEN ALONG ALPINE ROAD, BRICKFIELD ROAD, JAN
SMUTS HIGHWAY, WESTRIDGE OVERPASS BRIDGE, RAMSAY AVENUE, BEREA ROAD NORTH, OLD DUTCH ROAD, ALICE STREET, OLD FORT ROAD,
PRINCE ALFRED STREET, CATO STREET, WINDER STREET, POINT ROAD TO AUTHORISED TERMINUS AT END OF POINT ROAD NEAR SIGNAL ROAD. OUTWARD JOURNEY

THE TERMINAL POINT AT THE END OF POINT ROAD NEAR SIGNAL ROAD, ALONG POINT ROAD, BAY TERRACE, VICTORIA EMBANKMENT, STANGER STREET, ORDNANCE ROAD, LEOPOLD STREET, WARWICK AVENUE, VICTORIA BUS RANK, CANNONGATE ROAD, ALTERNATE WESTERN FREEWAY, GLIDE OFF WESTERN FREEWAY, BEREA ROAD, BEREA ROAD SOUTH, JAN SMUTS HIGHWAY, BRICKFIELD ROAD, ALPINE ROAD, UMGENI ROAD, QUARRY ROAD EAST TERMINUS AT ALPINE ROAD.

HARBOTTLE ROAD INWARD JOURNEY

THE TERMINUS AT HARBOTTLE ROAD, CENTRE STREET CORNER, THEN ALONG HARBOTTLE ROAD WEST ROAD, CRESCENT STREET, BRICKFIELD ROAD, JAN SMUTS HIGHWAY, WESTRIDGE OVERPASS BRIDGE, RAMSAY AVENUE, BEREA ROAD NORTH, OLD DUTCH ROAD, ALICE STREET, OLD FORT ROAD, PRINCE ALFRED STREET, CATO STREET, WINDER STREET, POINT ROAD TO AUTHORISED TERMINUS AT THE END OF POINT NEAR

OUTWARD:

FROM TERMINAL POINT AT THE END OF POINT ROAD NEAR SIGNAL ROAD, ALONG POINT ROAD, BAY TERRACEM VICTORIA EMBANKMENT, STANGER STREET, ORDNANCE ROAD, LEOPOLD STREET, WARWICK AVENUE, VICTORIA BUS RANK, CANNONGATE ROAD, ALTERNATE WESTERN FREEWAY, BEREA RAOD, BEREA ROAD SOUTH, JAN SMUTS HIGHWAY, BRICKFIELD ROAD, CRESCENT STREET, CENTRE STREET, HARBOTTLE ROAD TERMINUS.

HIPPOMERE ROAD INWARD JOURNEY:

THE TERMINUS AT KENNEDY ROAD, CLARE ESTATE, THEN ALOG KENNEDY ROAD, UMGENI ROAD, MAIN ROAD 448 (628). FREEWAY INTO QUARRY ROAD WEST, CLARE ROAD, RANDLES ROAD, BRICKFIELD ROAD, JAN SMUTS HIGHWAY, WESTRIDGE OVERPASS BRIDGE, RAMSAY AVENUE, BEREA ROAD NORTH, OLD DUTCH ROAD, ALICE STREET, MARKET ROAD, VICTORIA BUS RANK. OUTWARD JOURNEY:

FROM VICTORIA BUS RANK, CANONGATE ROAD, ALTERNATE WESTERN FREEWAY GLIDE OFF WESTERN FREEWAY BEREA ROAD, BEREA ROAD SOUTH, JAN SMUTS HIGHWAY, BRICKFIELD ROAD, GARTH ROAD, WATERFALL ROAD, RANDLES ROAD, CLARE ROAD, TO TERMINUS AT KENNEDY

SPENCER ROAD INWARD JOURNEY

THE TERMINUS O'FLAHERTY ROAD, CLARE ROAD, RANDLES ROAD, BRICKFIELD ROAD, JAN SMUTS HIGHWAY, WESTRIDGE OVERPASS BRIDGE, RAMSAY AVENUE, BEREA ROAD NORTH, OLD DUTCH ROAD, ALICE STREET, MARKET ROAD, VICTORIA BUS RANK.
OUTWARD JOURNEY:

FROM VICTORIA ROAD BUS RANK, CANONGATE ROAD, ALTERNATE WESTERN FREEWAY GLIDE OFF WESTERN FREEWAY, BEREA ROAD, BEREA ROAD SOUTH, JAN SMUTS HIGHWAY, BRICKFIELD ROAD, GARTH ROAD, WATERFALL ROAD, RANDLES ROAD, CLARE ROAD, SPENCER ROAD, QUARRY ROAD WEST, O'FLAHERTY ROAD TERMINUS.

APLINE ROAD

AFLINE TIONS
INWARD JOURNEY:
THE TERMINUSAT EAST SIDE OF ALPINE ROAD, NEAR ITS JUNCTION WITH QUARRY ROAD EAST THEN ALONG ALPINE ROAD, BRICKFIELD ROAD, JAN
SMUTS HIGHWAY, WESTRIDGE OVERPASS BRIDGE, RAMSAY AVENUE, BEREA ROAD NORTH, OLD DUTCH ROAD, ALICE STREET, MARKET ROAD, VICTORIA BUS RANK. OUTWARD JOURNEY



LGKZNG33-2022-NOV

REGION: ALL

FROM VICTORIA ROAD BUS RANK, CANONGATE ROAD ALTERNATE WESTERN FREEWAY GLIDE OFF WESTERN FREEWAY, BEREA ROAD, BEREA ROAD SOUTH, JAN SMUTS HIGHWAY, BRICKFILED OAD, ALPINE ROAD, UMGENI ROAD, QUARRY ROAD EAST, TERMINUS AT ALPINE ROAD.

INWARD JOURNEY: THE TERMINUS AT HARBOTTLE ROAD, CENTRE CORNER, THEN ALONG HARBOTTLE ROAD, WEST ROAD, CRESCENT STREET, BRICKFIELD ROAD, JAN SMUTS HIGHWAY, WESTRDIGE OVERPASS BRIDGE, RAMSAY AVENUE, BEREA ROAD NORTH, OLD DUTCH ROAD, ALICE STREET, MARKET ROAD, VICTORIA BUS RANK.

OUTWARD JOURNEY:
FROM VICTORIA BUS RANK, CANONGATE ROAD, ALTERNATE WESTERN FREEWAY GLIDE OFF WESTERN FEEWAY, BEREA ROAD, BEREA ROAD SOUTH, JAN SMUTS HIGHWAY, BRICKFIELD ROAD, CRESCENT STREET, CENTRE STREET, HARBOTTLE ROAD TERMINUS. HIPPOMERE ROAD

HIPPOMERE HOAD
INWARD JOURNEY:
THE TERMINUS KENNEDY ROAD, CLARE ESTATE THEN ALONG KENNEDY ROAD, UMGENI ROAD, MAIN ROAD 448 (628) FREEWAY INTO QUARRY ROAD
WEST, CLARE ROAD, RANDLES ROAD, BRICKFIELD ROAD, JAN SMUTS HIGHWAY, WESTRIDGE OVERPASS BRIDGE, RAMSAY AVENUE, BEREA ROAD
NORTH, OLD DUTCH ROAD, ALICE STREET, SOLDIERS WAY, SOLDIERS WAY BUS RANK.
OUTWARD JOURNEY:

FROM SOLDIERS WAY BUS RANK, FIELD STREET, LEOPOLD STREET, CANONGATE RAOD ALTERNATE WESTERN FREEWAY GLIDE OFF WESTERN FREEWAY, BEREA ROAD, BEREA ROAD SOUTH, JAN SMUTS HIGHWAY, BRICKFIELD ROAD, AGRTH ROAD, WATERFALL ROAD, RANDLES ROAD, CLARE ROAD TO TERMINUS AT KENNEDY ROAD.

SPENCER ROAD

INWARD JOURNEY:
THE TERMINUS AT O'FLAHERTY ROAD, CLARE ROAD, RANDLES ROAD, BRICKFIELD ROAD, JAN SMUTS HIGHWAY, WESTRDIGE OVERPASS BRIDGE, RAMSAY AVENUE, BEREA ROAD NORTH, OLD DUTCH ROAD, ALICE STREET, SOLDIERS WAY BUS RANK.

HAMBAY AVENUE, BEREA ROAD NORTH, OLD DUTCH ROAD, ALICE STREET, SOLDIERS WAY BUS HAMS.
OUTWARD JOURNEY:
FROM SOLDIERS WAY BUS RANK, FIELD STREET, LEOPOLD STREET, CANONGATE ROAD, ALTERNATE WESTERN FREEWAY, GLIDE OFF WESTERN
FREEWAY, BEREA ROAD, BEREA ROAD SOUTH, JAN SMUTS HIGHWAY, BRICKFIELD ROAD, GARTH ROAD, WATERFALL ROAD, RANDLES ROAD, CLARE
ROAD, SPENCER ROAD, QUARRY ROAD WEST, O'FLAHERTY ROAD TERMINUS.
ALPINE ROAD

INWARD JOURNEY:
THE TERMINUS AT EAST SIDE OF ALPINE ROAD NEAR ITS JUNCTION WITH QUARRY ROAD EAST THE ALONG ALPINE ROAD, BRICKFIELD ROAD, JAN SMUTS HIGHWAY, WESTRIDGE OVERPASS BRIDGE, RAMSAY AVENUE, BEREA ROAD NORTH, OLD DUTCH ROAD, ALICE STREET, SOLDIERS WAY, SOLDIERS WAY BUS RANK.

OUTWARD JOURNEY:
FROM SOLDIERS WAY BUS RANK, FIELD STREET, LEOPOLD STREET, CANONGATE ROAD, ALTERNATE WESTERN FREEWAY GLIDE OFF WESTERN
FREEWAY, BEREA ROAD, BEREA ROAD SOUTH, JAN SMUTS HIGHWAY, BRICKFIELD ROAD, ALPINE ROAD, UMGENI ROAD, QUARRY ROAD EAST TERMINUS AT ALPINE ROAD. HARBOTTLE ROAD

INWARD JOURNEY:

THE TERMINUS AT HARBOTTLE ROAD, CENTRE STREET CORNER, THEN ALONG HARBOTTLE ROAD, WEST ROAD, CRESCENT STREET, BRICKFIELD ROAD, JAN SMUTS HIGHWAY, WESTRIDGE OVERPASS BRIDGE, RAMSAY AVENUE, BEREA ROAD NORTH, OLD DUTCH ROAD, ALICE STREET, SOLDIERS WAY, SOLDIERS WAY BUS RANK.

OUTWARD JOURNEY:
FROM SOLDIERS WAY BUS RANK, FIELD ROAD, LEOPOLD STREET, CANONGATE ROAD, ALTERNATE WESTERN FREEWAY GLIDE OFF WESTERN
FREEWAY, BEREA ROAD, BEREA ROAD SOUTH, JAN SMUTS HIGHWAY, BRICKFIELD ROAD, CRESCENT STREET, CENTRE STREET, HARBOTTLE ROAD TERMINUS.

IIPPOMERE ROAD

INWARD JOURNEY

INWARD JOURNEY:
THE TERMINUS AT KENNEDY ROAD, CLARE ESTATE, THEN ALONG KENNEDY ROAD, UMGENI ROAD, MAIN ROAD 448 (R628) FREEWAY INTO QUARRY
ROAD WEST, CLARE ROAD, RANDLES ROAD, BRICKFIELD ROAD, JAN SMUTS HIGHWAY, WESTRIDGE OVERPASS BRIDGE, RAMSAY AVENUE, BEREA
ROAD NORTH, OLD DUTCH ROAD, ALICE STREET, SOLDIERS WAY, SOLDIERS WAY BUS RANK, FIELD STREET, OLD FORT ROAD, PRINCE ALFRED
STREET, CATO STREET, WINDER STREET, POINT ROAD TO AUTHORISED TERMINUS AT THE END OF POINT ROAD NEAR SIGNAL ROAD.
OUTWARD JOURNEY:
FROM TERMINAL POITN AT THE END OF POINT ROAD NEAR SIGNAL ROAD, ALONG POINT ROAD, BAY TERRACE, VICTORIA EMBANKMENT,

STN-ANGER STREET, ORDNANCE ROAD, SOLDIERS WAY BUS RANK, FIELD STREET, LEOPOLD STREET, CANONGATE ROAD ALTERNATE WESTERN FREEWAY GLIDE OFF WESTERN FREEWAY, BEREA ROAD, BEREA ROAD SOUTH, JAN SMUTS HIGHWAY, BRICKFIELD ROAD, GARTH ROAD, WATERFALL ROAD, RANDLES ROAD, CLARE ROAD TO TERMINUS AT KENNEDY ROAD. SPENCER BOAD

SPENCER HOAD INWARD JOURNEY: THE TERMINUS AT O'FLAHERTY ROAD, CLARE ROAD, RANDLES ROAD, BRICKFIELD ROAD, JAN SMUTS HIGHWAY, WESTRIDGE OVERPASS BRIDGE, RAMSAY AVENUE, BEREA ROAD NORTH, OLD DUTCH ROAD, ALICE STREET, SOLDIERS WAY, SOLDIERS WAY BUS RANK, FIELD STREET, OLD FORT ROAD, PRINCE ALFRED STREET, CATO STREET, WINDER STREET, POINT ROAD TO AUTHORISED TERMINUS AT END OF POINT ROAD NEAR SIGNAL

OUTWARD JOURNEY

OUTWARD JOURNEY:
FROM TERMINAL POINT AT END OF POINT ROAD NEAR SIGNAL ROAD, ALONG POINT ROAD, BAY TERRACE, VICTORIA EMBANKMENT, STANGER
STREET, ORDNANCE ROAD, SOLDIERS WAY, SOLDIERS WAY BUS RANK, FIELD STREET, LEOPOLD STREET, CANONGATE ROAD, ALTERNATE
WESTERN FREEWAY GLIDE OFF WESTERN FREEWAY, BEREA ROAD, BEREA ROAD SOUTH, JAN SMUTS HIGHWAY, BRICKFIELD ROAD, GARTH ROAD,
WATERFALL ROAD, RANDLES ROAD, CLARE ROAD, SPENCER ROAD, QUARRY ROAD WEST, O'FLAHERTY ROAD TERMINUS.
ALPINE ROAD

INWARD JOURNEY

INWARD JOURNEY:
THE TERMINUS EAST SIDE OF ALPINE ROAD NEAR ITS JUNCTION WITH QUARRY ROAD EAST THEN ALONG ALPINE ROAD, BRICKFIELD ROAD, JAN SMUTS HIGHWAY, WESTRIDGE OVERPASS BRIDGE, RAMSAY AVENUE, BEREA ROAD NORTH, OLD DUTCH ROAD, ALICE STREET, SOLDIERS WAY, SOLDIERS WAY BUS RANK, FIELD STREET, LO FORT ROAD, PRINCE ALFRED STREET, CATO STREET, WINDER STREET, POINT ROAD TO AUTHORISED TERMINUS AT END OF POINT ROAD NEAR SIGNAL ROAD.

OUTWARD JOURNEY:
THE TERMINAL POINT AT THE END OF POINT ROAD NEAR SIGNAL ROAD, ALONG POINT ROAD, BAY TERRACE, VICTORIA EMBANKMENT, STANGER STREET, ORDNANCE ROAD, SOLDIERS WAY, SOLDIERS WAY BUS RANK, FIELD STREET, LEOPOLD STREET, CANONGATE ROAD, ALTERNATE
WESTERN FREEWAY, BILDE OFF WESTERN FREEWAY, BEREA ROAD, BEREA ROAD SOUTH, JAN SMUTS HIGHWAY, BRICKFIELD ROAD, ALPINE ROAD,
MINGEN BOAD, OLL REY POOR LEAST TERMINUS AT ALL PINE BOAD.

UMGENI ROAD, QUARRY ROAD EAST TERMINUS AT ALPINE ROAD.

HARBOTTLE ROAD INWARD JOURNEY:

THE TERMINUS AT HARBOTTLE ROAD, CENTRE STREET CORNER, THEN ALONG HARBOTTLE ROAD, WEST ROAD, CRESCENT STREET, BRICKFIELD ROAD, JAN SMUTS HIGHWAY, WESTROIGE OVERPASS BRIDGE, RAMSAY AVENUE, BEREA ROAD NORTH, OLD DUTCH ROAD, ALICE STREET, SOLDIERS WAY, SOLDIERS WAY BUS RANK, FIELD STREET, OLD FORT ROAD, PRINCE ALFRED STREET, CATO STREET, WINDER STREET, POINT ROAD TO AUTHORISED TERMINUS AT END OF POINT ROAD NEAR SIGNAL ROAD.

HOAD TO AUTHORISED TERMINUS AT END OF POINT HOAD NEAR SIGNAL HOAD.

OUTWARD JOURNEY:
FROM TERMINAL POINT AT THE END OF POINT ROAD NEAR SIGNAL ROAD ALONG POINT ROAD, BAY TERRACE, VICTORIA EMBANKMENT, STANGER
STREET, ORDNANCE ROAD, SOLDIERS WAY, SOLDIERS WAY BUS RANK, FIELD STREET, LEOPOLD STREET, CANONGATE ROAD, ALTERNATE
WESTERN FREEWAY GLIDE OF WESTERN FREEWAY, BEREA ROAD, BEREA ROAD SOUTH, JAN SMUTS HIGHWAY, BRICKFIELD ROAD, CRESCENT
STREET, CENTRE STREET, TERMINUS AT HARBOTTLE ROAD.

ALL SERVICES ARE TO BE ROTATED ON WEEKLY BALLOTS.
 RANK MANAGERS TO BE APPOINTED ON MUTUAL AGREEMENT BETWEEN BUS OPERATORS.



LGKZNG33-2022-NOV

REGION: ALL

THERE SHALL BE A COMMUNAL TIME TABLE.

POINT ROAD/SOMTSEU ROAD/VICTORIA TERMINUS

EXISTING ROUTE HIPPOMERE

HIPPUMERE
INWARD JOURNEY:
THE TERMINUS AT KENNEDY ROAD, CLARE ESTATE ALONG KENNEDY ROAD, UMGENI ROAD, MAIN ROAD 448 (R628) FREEWAY INTO QUARRY ROAD
WEST, CLARE ROAD, RANDLES ROAD, GLIDE INTO FREEWAY, FREEWAY GLIDE OFF ONTO RAMSAY AVENUE, BERE ROAD NORTH, OLD DUTCH ROAD,
ALICE STREET, OLD FORT ROAD, NMR AVENUE, SOMTSEU ROAD (STANGER STREET), PRINCE ALFRED STREET, CATO STREET, WINDER STREET,
POINT ROAD TO AUTHORISED TERMINUS AT END OF POINT ROAD NEAR SIGNAL ROAD. OUTWARD JOURNEY:

CONWARD JOINNET.

FROM TERMINAL POINT AT END OF POINT ROAD NEAR SIGNAL ROAD, ALONG BAY TERACE, VICTORIA EMBANKMENT, STANGER STREET, SOMTSEU
RAOD, NMR AVENUE, WALNUT ROAD, ORDNANCE ROAD, LEOPOLD STREET, WARWICK AVENUE, VICTORIA BUS RANK, CANONGATE ROAD, WESTERN
FREEWAY GLIDE OFF WESTERN FREEWAY ONTO GARTH ROAD, WATERFALL ROAD, RANDLES ROAD, CLARE ROAD TO TERMINUS AT KENNEDY

INWARD JOURNEY

INWARD JOURINEY:
THE TERMINUS AT O'FLAHERTY ROAD, CLARE ROAD, RANDLES ROAD, GLIDE INTO FREEWAY, FREEWAY GLIDE OFF FREEWAY ONTO RAMSAY
AVENUE, BEREA ROAD NORTH, OLD DUTCH ROAD, ALICE STREET, OLD FORT ROAD, NMR AVENUE, SOMTSEU ROAD, (STANGER STREET) PRINCE
ALFRED STREET, CATO STREET, WINDER STREET, POINT ROAD TO AUTHORISED TERMINUS AT END OF POINT ROAD NEAR SIGNAL ROAD.

OUTWARD JOURNEY:
THE TERMINAL POINT AT THE END OF POINT ROAD NEAR SIGNAL ROAD, ALONG BAY TERRACE, VICTORIA EMBANKMENT, STANGER STREET, SOMTSEU ROAD, NMR AVENUE, WALNUT ROAD, ORDNANCE ROAD, SOLDIERS WAY, SOLDIERS WARWICK AVENUE, VICTORIA BUS TERMINUS, CANINGATE ROAD, WESTERN FREEWAY GLIDE OFF WESTERN FREEWAY ONTO GARTH ROAD, WATERFALL ROAD, RANDLES ROAD, CLARE ROAD, SPENCER ROAD, QUARRY ROAD WEST, O'FLAHERTY ROAD TERMINUS. ALPINE ROAD

ALPINE HOAD INWARD JOURNEY:
THE TERMINUS AT EAST SIDE OF ALPINE ROAD NEAR EAST JUNCTION WITH QUARRY ROAD EAST THEN ALONG ALPINE ROAD, BRICKFIELD ROAD, RANDLES ROAD, GLIDE INTO FREEWAY, FREEWAY THEN GLIDE ONTO RAMSAY AVENUE, BEREA ROAD NORTH, OLD DUTCH ROAD, ALICE STREET, OLD FORT ROAD, NMR AVENUE, SOMTSEU ROAD (STANGER STREET), PRINCE ALFRED STREET, CATO STREET, WINDER STREET, POINT ROAD TO AUTHORISED TERMINUS AT END OF POINT ROAD NEAR SIGNAL ROAD. OUTWARD JOURNEY:

THE TERMINAL POINT AT THE END OF POINT ROAD NEAR SIGNAL ROAD ALONG POINT ROAD, BAY TERRACE, VICTORIA EMBANKMENT, STANGER STREET, SOMTSEU ROAD, NMR AVENUE, WALNUT ROAD, ORDNANCE ROAD, LEOPOLD STREET, CANONGATE ROAD, WESTERN FREEWAY, GLIFE OFF WESTERN FREEWAY ONTO BRICKFIELD ROAD, ALPINE ROAD, QUARRY ROAD EAST, TERMINUS AT ALPINE ROAD.

HARBOTTLE ROAD INWARD JOURNEY

THE TERMINUS AT HARBOTTLE ROAD. CENTRE STREET CORNER. THEN ALONG HARBOTTLE ROAD, WEST ROAD. CRESCENT STREET, BRICKFIELD ROAD, RANDLES ROAD, GLIDE INTO FREEWAY, FREEWAY THEN GLIDE ONTO RAMSAY AVENUE, BEREA ROAD NORTH, OLD DUTCH ROAD, ALICE STREET, OLD FORT ROAD, NMR AVENUE, SOMTSEU ROAD (STANGER STREET), PRINCE ALFRED STREET, CATO STREET, WINDER STREET, POINT ROAD TO AUTHORISED TERMINUS AT END OF POINT ROAD NEAR SIGNAL ROAD.

HOAD TO AUTHORISED TERMINOS AT END OF POINT ROAD NEAR SIGNAL ROAD.

OUTWARD JOURNEY:

THE TERMINUS POINT AT THE END OF POINT ROAD NEAR SIGNAL ROAD, ALONG POINT ROAD, BAY TERRACE, VICTORIA EMBANKMENT, STANGER STREET, SOMTSEU ROAD, NMR AVENUE, WALNUT ROAD, ORDNANCE ROAD, LEOPOLD STREET, WARWICK AVENUE, VICTORIA BUS TERMINUS, CANINGATE ROAD, WESTERN FREEWAY GLIDE OFF WESTERN FREEWAY ONTO BRICKFIELD ROAD, CRESCENT STREET, CENTRE STREET, HARBOTTLE ROAD TERMINUS.

POINT ROAD/SOMTSEU ROAD, SOLDIERS WAY TERMINUS

EXISTING ROUTE

EXISTING HOUTE
HIPPOMERE ROAD
INWARD JOURNEY:
THE TERMINUS AT KENNEDY ROAD, CLARE ESTATE, THEN ALONG KENNEDY ROAD, UMGENI ROAD, MAIN ROAD 448 (R628) FREEWAY INTO QUARRY
ROAD WEST, CLARE ROAD, RANDLES ROAD, GLIDE INTO FREEWAY, FREEWAY GLIDE INTO RAMSAY AVENUE, BEREA ROAD NORTH, OLD DUTCH
ROAD, ALICE STREET, OLD FORT ROAD, SOLDIERS WAY, SOLDIERS WAY BUS RANK, FIELD STREET, ALBERT STREET, OLD FORT ROAD, NMR AVENUE, SOMTSEU ROAD, (STANGER STREET) PRINCE ALFRED STREET, CATO STREET, WINDER STREET, POINT ROAD TO AUTHORISED TERMINUS

AVENUE, SOMTSEU ROAD, (STANGER STREET) PRINCE ALFRED STREET, CATO STREET, WINDER STREET, POINT ROAD TO AUTHORISED TERMINUS AT THE END OF POINT ROAD NEAR SIGNAL ROAD.

OUTWARD JOURNEY:
THE TERMINAL POINT AT THE END OF POINT ROAD NEAR SIGNAL ROAD, ALONG POINT ROAD, BAY TERRACE, VICTORIA EMBANKEMENT, STANGER STREET, SOMTSEU ROAD, NMR AVENUE, WALNUT ROAD, ORDNANCE ROAD, SOLDIERS WAY, SOLDIERS WAY BUS RANK, FILED STREET, LEOPOLD STREET, CANONGATE ROAD, WESTERN FREEWAY GLIDE OFF WESTERN FREEWAY ONTO GART ROAD, WATERFALL ROAD, RANDLES ROAD, CLARE ROAD TO TERMINUS AT KENNEDY ROAD

SPENCER ROAD INWARD JOURNEY:

THE TERMINUS AT O'FLAHERTY ROAD, CLARE ROAD, RANDLES ROAD, GLIDE INTO FREEWAY, FREEWAY, GLIDE ONTO RAMSAY AVENUE, BEREA ROAD NORTH, OLD DUTCH ROAD, ALICE STREET, OLD FORT ROAD, SOLDIERS WAY, SOLDIERS WAY BUS RANK, FIELD STREET, ALBERT STREET, OLD FORT ROAD, NMR AVENUE, SOMTSEU ROAD, (STANGER STREET), PRINCE ALFRED STREET, CATO STREET, WINDER STREET, POINT ROAD TO AUTHORISED TERMINUS AT END OF POINT ROAD NEAR SIGNAL ROAD.

AUTHORISED TERMINUS AT END OF POINT ROAD NEAR SIGNAL ROAD.
OUTWARD JOURNEY:
THE TERMINAL POINT AT THE END OF POINT ROAD NEAR SIGNAL ROAD, ALONG POINT ROAD, BAY TERRACE, VICTORIA EMBANKMENT, STANGER
STREET, SOMTSEU ROAD, NMR AVENUE, WALNUT ROAD, ORDNANCE ROAD, SOLDIERS WAY, SOLDIERS WAY BUS RANK, FIELD STREET, LEOPOLD
STREET, CANONGATE ROAD, WESTERN FREEWAY, GLIDE OFF WESTERN FREEWAY ONTO GARTH ROAD, WATERFALL ROAD, RANDLES ROAD, CLARE
ROAD, CLARE ROAD, SPENCER ROAD, QUARRY ROAD WEST, O'FLAHERTY ROAD TERMINUS.

ALPINE ROAD,
INWARD JOURNEY:
THE TERMINUS AT EAST SIDE OF ALPINE ROAD NEAR ITS JUNCTION WITH QUARRY ROAD EAST, ALONG ALPINE ROAD, BRICKFIELD ROAD, RANDLES
ROAD, GLIDE INTO FREEWAY, FREEWAY GLIDE ONTO RAMSAY AVENUE, BEREA ROAD NORTH, OLD DUTCH ROAD, ALICE STREET, OLD FORT ROAD,
SOLDIERS WAY, SOLDIERS WAY BUS RANK, FIELD STREET, ALBERT STREET, OLD FORT ROAD, NMR AVENUE, SOMTSEU ROAD, (STANGER STREET)
PRINCE ALFRED STREET, CATO STREET, WINDER STREET, POINT ROAD TO AUTHORISED TERMINUS AT END OF POINT ROAD NEAR SIGNAL ROAD. OUTWARD JOURNEY:

THE TERMINAL POINT AT THE END OF POINT ROAD NEAR SIGNAL ROAD, ALONG POINT ROAD, BAY TERRACE, VICTORIA EMBANKMENT, STANGER STREET, SOMTSEU ROAD, NMR AVENUE, WALNUT ROAD, ORDNANCE ROAD, SOLDIERS WAY, SOLDIERS WAY BUS RANK, FIELD STREET, LEOPOLD STREET, CANONGATE ROAD, WESTERN FREEWAY, GLIDE OF WESTERN FREEWAY ONTO BRICKFIELD ROAD, ALPINE ROAD, QUARRY ROAD EAST TERMINUS AT ALPINE ROAD HARBOTTLE ROAD

INWARD JOURNEY

INWARD JOURNEY:
THE TERMINUS AT HARBOTTLE ROAD, CENTRE STREET CORNER THEN ALONG HARBOTTLE ROAD, WEST ROAD, CRESCENT STREET, BRICKFIELD
ROAD, RANDLES ROAD, GLIDE INTO FREEWAY, FREEWAY GLIDE ONTO RAMSAY AVENUE, BEREA ROAD NORTH, OLD DUTCH ROAD, ALICE STREET,
OLD FORT ROAD, SOLDIERS WAY BUS RANK, FIELD STREET, ALBERT STREET, OLD FORT ROAD, NMR AVENUE, SOMTSEU ROAD, STANGER STREET,
PRINCE ALFRED STREET, CATO STREET, WINDER STREET, POINT ROAD TO AUTHORISED TERMINUS AT END OF POINT ROAD NEAR SIGNAL ROAD.
OUTWARD JOURNEY:

THE TERMINAL POINT AT END OF POINT ROAD NEAR SIGNAL ROAD, ALONG POINT ROAD, BAY TERRACE, VICTORIA EMBANKMENT, STANGER STREET, SOMTSEU ROAD, NMR AVENUE, WALNUT ROAD, ORDNANCE ROAD, SOLDIERS WAY, SOLDIERS WAY BUS RANK, FIELD STREET, LEOPOLD STREET, CANONGATE ROAD, WESTERFN FREEWAY GLIDE OFF WESTERN FREEWAY ONTO BRICKFIELD ROAD, CRESCENT STREET, CENTRE STREET,



LGKZNG33-2022-NOV

REGION: ALL

3) Applicant: PZJ NQAYI ID NO. 7509200406083

ID NO. 7509200406083

Association: HOPEWELL TAXI ASSOCIATION

5) Existing Licence Holder: NOT APPLICABLE

ID NO. NOT APPLICABLE

7) Type of application: NEW OPERATING LICENCE

9) Vehicle Type: MINIBUS

O) Vehicle Type: MINIDUC

11) Region: UMGUNGUNDLOVU

2)

4)

6) Existing Licence Holder Address: NOT APPLICABLE

Applicant Address:

P O BOX 116 THORNVILLE

8) Operating Licence Number: LGKZN0403001944

Gazette Number: LGKZNG33-2022-NOV

10) 1 X 15 (SEATED) + 0 (STANDING)

12.1 22068T2100I910047691 - CHARTER SERVICE

FROM HOPEWELLTAXI RANK TO POINT WITHIN THE PROVINCE OF KZN. NO PICKING UP OR SETTING DOWN OF PASSENGERS EN ROUTE.

12.2 22068T2100D510047689 - HOPEWELL TO MATATIELE

INBOUND FROM: HOPEWELL TAXI RANK P117 (KPX0001) VIA P117, P338, MR5, DURBAN, CHILLEY, SHEPSTONE, RETURN SHEPSTONE, MR5, (N2) TO MATATIELE.

OUTBOUND FROM: MATATIELE VIA (N2), MR5, SHEPSTONE, RETURN SHEPSTONE, CHILLEY, DURBAN, MR5, P388, P117 TO (DESTINATION): HOPEWELL

12.3 22068T2100H300047690 - HOPEWELL TO PIETERMARITZBURG.

INBOUND FROM: HOPEWELL TAXI RANK P117(KPX0001) VIA P117, P338, MR5, RICHMOND, ALEXANDRA, COLLEGE, WEST, BERG TO BERG STREET RANK NO.4-JAMES TO EAST(KPC0027).

OUTBOUND FROM: BERG STREET RANK NO.4-JAMES TO EAST (KPC0027) VIA BERG, EAST, PIETERMARITZ, WEST, COLLEGE, ALEXANDRA, RICHMOND, MR5,P338, P117 TO HOPEWELL TAXI RANK P117 (KPX001).

CONDITIONS: NO PICKING UP OR SETTING DOWN OF PASSENGERS BETWEEN EAST AND FOXHILL ON BOTH FORWARD AND RETURN TRIPS.

2)



GAZETTE

LGKZNG33-2022-NOV

REGION: ALL

Application Number: APP0146175 1)

Applicant: ZN SITHOLE 3) ID NO. 8408166069085

Association: BHEKISIZWE TAXI ASSOCIATION

Existing Licence Holder: NOT APPLICABLE 5)

ID NO. NOT APPLICABLE

Type of application: NEW OPERATING LICENCE 7)

9) Vehicle Type: MINIBUS Region: KING CETSHWAYO 11)

4) Applicant Address:

NKANDLA

Existing Licence Holder Address: 6)

NOT APPLICABLE

8) **Operating Licence Number: NOTAVAILABLE**

Gazette Number: LGKZNG33-2022-NOV

1 X 15 (SEATED) + 0 (STANDING) 10)

12.1

2207EP1205GJ10121271 - NKANDLA TO JOHANNESBURG CBD FROM DOLWANE (NKANDLA) TAXI RANK TAKE P16/2 & P16/3 ROAD, TO R55, TURN LEFT TO R48, THEN LEFT TO R68 IN NQUTHU TO BLOOD RIVER STREET, INTO R34, UTRECHT CONTINUE TO STOP STREET, TURN RIGHT INTO R23 VOLKSRUST ROAD, INTO LAINGNEK STREET, TURN LEFT INTO STREET, INTO H34, OTRECHT CONTINUE TO STOP STREET, TORN RIGHT INTO H23 VOLKSRUST HOAD, INTO LAINGNER STREET, I OHN LEFT INTO JOUBERT STREET, RIGHT AGAIN INTO PIENAAR STREET, IN OULSPRUST, CONTINUE ALONG R23, INTO BOTHA STREET, RIGHT ON LOMBARD STREET, LEFT TO R23, PASS ON KROGH STREET, IN STANDERTON, CONTINUE ON R23, PASS GREYLINGSTAD, BALFOUR, TURNING RIGHT INTO N3, CONTINUE LEFT INTO M2 WEST, SET DOWN PASSENGERS, RIGHT INTO MAIN REEF ROAD, TURNING LEFT ON THE SAME STREET, JOIN JOHN PAGE ROAD, INTO JEPPE STATION, TURN LEFT INTO COMMISSIONER STREET SET DOWN PASSENGERS, CONTINUE TURN RIGHT INTO VON WIELLIGH, SET DOWN PASSENGERS, CONTINUE TURN RIGHT INTO RISSIK STREET, SET DOWN PASSENGERS, CONTINUE TURN RIGHT INTO RISSIK STREET, SET DOWN PASSENGERS, CONTINUE TURN RIGHT INTO HEIN STREET, SET DOWN PASSENGERS, CONTINUE TURN RIGHT INTO HEIN MUNICIPALITY OF COLUMNISORY. JOHANNESBURG

FROM PARK CITY ON THE DE VILLIERS, TURN LEFT INTO HARRISON STREET, CONTINUE TURN LEFT INTO MARKET STREET, CONTINUE TURN RIGHT INTO JOHN PAGE INTO MAIN REEF TURN INTO M2, CONTINUE LEFT INTO FREEWAY, CONTINUE SAME ROUTE AS ON THE FORWARD JOURNEY.

12.2 2207EP22068T10121256 - DOLWANE TO PIETERMARITZBURG

FROM (NKANDLA) DOLWANE TAXI RANK, TURN RIGHT ON P16/2, PICK UP AND SET DOWN, TO JOHNSON'S DRIFT UP TO KRANSKOP, PICK UP ON THE STOP SIGN, TURN RIGHT SET DOWN TO JOIN R74, GO (RESTRICTED FROM PICKING UP AND SETTING DOWN) PASS KRANSKOP, BEFORE GREYTOWN, TURN LEFT TO JOIN R33, GO AHEAD TO PASS MISAPH, AT THE STOP SIGN TURN LEFT TO JOIN R33 AND GREYTOWN ROAD, BHAMBATHA ROAD, JUST BEFORE ENTERING THE TOWN (PIETERMARITZBURG), TURN RIGHT TO MASUKWANE TAXI RANK AND NOT RETURN TRIP.

12.3

2207EP2206LS10121257 - DOLWANE TO DURBAN
FROM (NKANDLA) DOLWANE TAXI RANK, TURN RIGHT O JOIN R16/2, DOWN TO JOHNSON'S DRIFT UP TO KRANSKOP, ON THE STOP SIGN TURN RIGHT
TO JOIN R74, PASS KRANSKOP, DOWN TO STANGER, PASS STANGER AND KEEP LEFT TO JOIN N2 TO DURBAN, TURN LEFT TO JOIN VICTORY STREET,
TURN LEFT TO JOIN MARKET STREET, TURN LEFT TO MARKET TAXI RANK AND RETURN

2207EP2206Y410121267 - DOLWANE TO MELMOTH 12.4

FROM DOLWANE TAXI RANK, TURN LEFT TO JOIN P16/2, PICK UP AND SET DOWN PASSENGERS, GO AHEAD TILL Y-JUNCTION, WRITTEN QUDENI AND NQUTU, PICK UP AND SET DOWN PASSENGERS, TAKE THE RIGHT HAND TO JOIN P90, GO DOWN AND CROSS NSUZE BRIDGE, PICK UP AND SET DOWN PASSENGERS, GO AND PASS VULEKA, GO AHEAD AGAIN TILL STOP SIGN, TURN LEFT TO JOIN R68, GO ON AND CROSS MHLATHUZE BRIDGE, SET DOWN PASSENGERS, GO PASS KTAZA, STRAIGHT ON TILL STOP SIGN, TURN RIGHT TO JOIN R34, FROM ULUNDI, SET DOWN PASSENGERS, GO STRAIGHT TILL PASS GARAGE, TURN LEFT ON VICTORIA STREET, TURN LEFT AGAIN INTO MELMOTH TAXI RANK.

12.5 2207EP2206YH10121270 - 8.DOLWANE TO ULUNDI.

> FROM (NKANDLA) DOLWANE TAXI RANK, TURN LEFT TO JOIN P16/2, PICK UP AND SET DOWN PASSENGERS, GO ON TILL Y-JUNCTION WRITTEN QUDENI AND NQUTU, PICK UP AND SET DOWN PASSENGERS, TAKE THE RIGHT HAND TO JOIN P90, PICK UP AND SET DOWN PASSENGERS, GO DOWN TILL NSUZE BRIDGE, GO ON AND PASS VULEKA TILL STOP SIGN, SET DOWN PASSENGERS ONLY, TURN LEFT TO JOIN P50/3, DRIVE 1KM, TURN RIGHT TO JOIN R68, GO ON AND CROSS MHLATHUZE BRIDGE, SET DOWN PASS KATAZA, JUST AFTER KATAZA, TURN LEFT, GO STRAIGHT PASS MTHONJANENI LODGE TILL STOP SIGN, TURN LEFT TO JOIN R66, GO DOWN TURN RIGHT TILL UNDER RAILWAY BRIDGE, TURN RIGHT TO ULUNDI TAXI RANK AND NO RETURN TRIPS

2207EP22071T10121260 - DOLWANE TO ESHOWE 12.6

FROM (NANDLA) DOLWANE TAXI RANK, TURN RIGHT TO JOIN P16/3, SET DOWN, PICK UP PASSENGERS, JUST BEFORE JOHNSONS DRIFT BRIDGE, TURN LEFT TO JOIN P15, PICK UP AND SET DOWN PASSENGERS, GO AHEAD TILL NSUZE BRIDGE, PICK AND SET DOWN PASSENGERS, CROSS IT UP TO LINDELA, AT THE STOP SIGN, SET DOWN PASSENGERS ONLY, RIGHT ON P15, GO AHEAD TILL STOP SIGN P50/2, TURN RIGHT, GO STRAIGHT AND PASS GEORGE HOTEL AT ESHOWE, TAKE LEFT TO ESHOWE TAXI RANK AND RETURN.

12.7 2207EP2207EP00121259 - DOLWANE TO NKANDLA

ZEOVER 220 FER DOLLWANG TAXI RANK, TURN LEFT TO JOIN PICK UP AND SET DOWN PASSENGERS P16/2, GO AHEAD TILL Y-JUNCTION, WRITTEN QUDENI AND NQUTU, TAKE THE RIGHT HAND, JOIN P90, PICK UP AND SET DOWN PASSENGERS, GO ON TILL NSUZE BRIDGE, NO PICK UP AND SET DOWN, CROSS IT GO ON AND PASS VULEKA ON THE TARRED ROAD TILL STOP SIGN, TURN RIGHT TO JOIN P50/3, GO STRAIGHT TO TOWN PASS POLICE STATION, TURN RIGHT TO NKANDLA TAXI RANK AND RETURN

2207EP2207GY10121268 - DOLWANE TO NQUTU
FROM (NKANDLA) DOLWANE TAXI RANK, TURN LEFT TO JOIN P16/2, PICK UP SET DOWN GO ON THE Y-JUNCTION, WRITTEN QUDENI AND NQUTU,
TAKE THE LEFT HAND TO JOIN P16/3, PICK UP AND SET DOWN PASSENGERS, DRIVE ON TO PASS EKOMBE POLICE STATION AND HOSPITAL, PASS
QUDENI TAXI RANK, PASS MACHUWNINI CLINIC, UP TO SLUTSHANA PICK UP AND SET DOWN PASSENGERS, ON THE STOP SIGN TURN LEFT TO JOIN
R68, SET DOWN PASSENGERS AND GO STRAIGHT TO NQUTU, AT THE 4 WAY STOP, TURN RIGHT TO SET DOWN PASSENGERS, TURN LEFT TO NQUTU TAXI RANK AND RETURN THE SAME AS ABOVE.

2207EP2207KA10121258 - DOLWANE TO KRANSKOP 12.9

ZEDIEFZZOTRATUIZTESS - DOLWANE TO KRAINSKOP FROM (NKANDLA) DOLWANE TAXI RANK, TURN RIGHT TO JOIN R16/2, PICK UP AND SET DOWN PASSENGERS TO JOHNSONS DRIFT, PICK UP AND SET DOWN PASSENGERS, CROSS THE TUGELA BRIDGE, GO UP AND PASS GCOTHOYI, PICK UP AND SET DOWN PASSENGERS, TILL TO KRANSKOP, AT THE STOP SIGN TURN RIGHT TO KRANSKOP TAXI RANK AND RETURN



LGKZNG33-2022-NOV

REGION: ALL

1)	Application Number: APP0146241	2)	Gazette Number: LGKZNG33-2022-NOV	
3)	Applicant: RZ MFEKAYI ID NO. 5509040424082 Association: KWAMBONAMBI LOCAL & LONG D. TAXI ASS.	4)	Applicant Address: P.O. BOX 81847 NSELENI	
5)	Existing Licence Holder: NOT APPLICABLE ID NO. NOT APPLICABLE	6)	3880 Existing Licence Holder Address: NOT APPLICABLE	
7)	Type of application: NEW OPERATING LICENCE	8)	Operating Licence Number: NOTAVAILABLE	
9)	Vehicle Type: MINIBUS	10)	1 X 15 (SEATED) + 0 (STANDING)	
11)	Region: KING CETSHWAYO			
12.1	2207UV22074410055893 - KWAMBONAMBI TO MTUBATUBA FROM KWAMBONAMBI TAXI RANK IN REGIA STREET AT KWAMBONAMBI, GO DOWN THE ROAD (REGIA STREET), TURN RIGHT INTO P232, GO DOWN THE ROAD, TURN LEFT INTO N2 FREEWAY, PASS PENICUICK, TEZA, SAFARI, KWAMSANI. ALTERNATIVE: FROM KWAMBONAMBI TAXI RANK IN REGIA STREET AT KWAMBONAMBI, GO DOWN THE ROAD (REGIA STREET), TURN RIGHT INTO P232, GO DOWN THE ROAD, TURN LEFT ONTO N2 FREEWAY, PASS PENICUICK, TEZA, SAFARI, KWAMSANI, TURN RIGHT INTO R618, RIGHT INTO THE PLATZA RANK, OFFLOAD AND RETURN WITHOUT PASSENGERS.			
12.2	2207UV2207UV00055891 - SOKHULU TO KWAMBONAMBI FROM SOKHULU TAXI RANK, GO DOWN MAPHELANE ROAD, PASS CASOLINE SAW MILL, PASS MALANGA PAN, PASS QEDUSIZI BOTTLE STORE, GO ACROSS N2 FREEWAY, GO UP P232 ROAD, TURN LEFT TO REGIA STREET, GO DOWN THE ROAD TO KWAMBONAMBI TAXI RANK.			
12.3	2207UV2207W310055890 - KWAMBONAMBI TO RICHARDS BAY FROM KWAMBONAMBI TAXI RANK IN REGIA STREET AT KWAMBONAMBI, GO DOWN THE ROAD (REGIA STREET), TURN RIGHT TO P232, GO DOWN TURN LEFT TO N2 FREEWAY, GO DOWN PASS MPOSA, PASS ENSELENI, TURN LEFT TO D249, GO UP THE ROAD TURNING LEFT TO KRUGERRAND ROAD, GO DOWN TO CBD TAXI RANK AT RICHARDS BAY, OFFLOAD AND RETURN WITH PASSENGERS			
12.4	2207UV2207XJ10055888 - KWAMBONAMBI TO EMPANGENI			

FROM KWAMBONAMBI TAXI RANK IN REGIA STREET AT KWAMBONAMBI GO DOWN THE ROAD (REGIA STREET), TURN LEFT TO P232, GO UP THE ROAD TO P497, TURN RIGHT TO P511 TO BHUBHUBHU & MTHWANA THEN TURN BACK TO P497, AGAIN PASS ZONZA, MBABE & MABHUYENI, GO DOWN AND TURN TO R34, GO DOWN UKULA STREET, TURN RIGHT TO BIYELA STREET, TURN RIGHT TO MAIN STREET, GO TO A-RANK EMPANGENI, OFFLOAD AND RETURN WITH PASSENGERS.



LGKZNG33-2022-NOV

REGION: ALL

Gazette Number: LGKZNG33-2022-NOV

Operating Licence Number: NOTAVAILABLE

Existing Licence Holder Address:

1 X 12 (SEATED) + 0 (STANDING)

Applicant Address:

NOT APPLICABLE

EMPANGENI

1)	Ap	plication	Number:	APP0146246
----	----	-----------	---------	------------

3) Applicant: S MTHEMBU

ID NO. 7905045835082

Association: KWAMBONAMBI LOCAL & LONG D. TAXI ASS.

5) Existing Licence Holder: NOT APPLICABLE

ID NO. NOT APPLICABLE

7) Type of application: NEW OPERATING LICENCE

9) Vehicle Type: MINIBUS

11) Region: KING CETSHWAYO

12.1 2207UV22074410055893 - KWAMBONAMBI TO MTUBATUBA

FROM KWAMBONAMBI TAXI RANK IN REGIA STREET AT KWAMBONAMBI, GO DOWN THE ROAD (REGIA STREET), TURN RIGHT INTO P232, GO DOWN THE ROAD, TURN LEFT INTO N2 FREEWAY, PASS PENICUICK, TEZA, SAFARI, KWAMSANI.

2)

4)

6)

8)

10)

AI TERNATIVE:

FROM KWAMBONAMBI TAXI RANK IN REGIA STREET AT KWAMBONAMBI, GO DOWN THE ROAD (REGIA STREET), TURN RIGHT INTO P232, GO DOWN THE ROAD, TURN LEFT ONTO N2 FREEWAY, PASS PENICUICK, TEZA, SAFARI, KWAMSANI, TURN RIGHT INTO R618, RIGHT INTO THE PLATZA RANK, OFFLOAD AND RETURN WITHOUT PASSENGERS.

12.2 2207UV2207UV00055891 - SOKHULU TO KWAMBONAMBI

FROM SOKHULU TAXI RANK, GO DOWN MAPHELANE ROAD, PASS CASOLINE SAW MILL, PASS MALANGA PAN, PASS QEDUSIZI BOTTLE STORE, GO ACROSS N2 FREEWAY, GO UP P232 ROAD, TURN LEFT TO REGIA STREET, GO DOWN THE ROAD TO KWAMBONAMBI TAXI RANK.

12.3 2207UV2207W310055890 - KWAMBONAMBI TO RICHARDS BAY

FROM KWAMBONAMBI TAXI RANK IN REGIA STREET AT KWAMBONAMBI, GO DOWN THE ROAD (REGIA STREET), TURN RIGHT TO P232, GO DOWN TURN LEFT TO N2 FREEWAY, GO DOWN PASS MPOSA, PASS ENSELENI, TURN LEFT TO D249, GO UP THE ROAD TURNING LEFT TO KRUGERRAND ROAD, GO DOWN TO CBD TAXI RANK AT RICHARDS BAY, OFFLOAD AND RETURN WITH PASSENGERS

12.4 2207UV2207XJ10055888 - KWAMBONAMBI TO EMPANGENI

FROM KWAMBONAMBI TAXI RANK IN REGIA STREET AT KWAMBONAMBI GO DOWN THE ROAD (REGIA STREET), TURN LEFT TO P232, GO UP THE ROAD TO P497, TURN RIGHT TO P511 TO BHUBHUBHU & MTHWANA THEN TURN BACK TO P497, AGAIN PASS ZONZA, MBABE & MABHUYENI, GO DOWN AND TURN TO R34, GO DOWN UKULA STREET, TURN RIGHT TO BY STREET, TURN RIGHT TO MAIN STREET, GO TO A-RANK EMPANGENI, OFFLOAD AND RETURN WITH PASSENGERS.



LGKZNG33-2022-NOV

REGION: ALL

1)	Application Number: APP0146250	2)	Gazette Number: LGKZNG33-2022-NOV	
3)	Applicant: RZ MFEKAYI ID NO. 5509040424082 Association: KWAMBONAMBI LOCAL & LONG D. TAXI ASS.	4)	Applicant Address: P.O. BOX 81847 NSELENI	
5)	Existing Licence Holder: NOT APPLICABLE ID NO. NOT APPLICABLE	6)	3880 Existing Licence Holder Address: NOT APPLICABLE	
7)	Type of application: NEW OPERATING LICENCE	8)	Operating Licence Number: NOTAVAILABLE	
9)	Vehicle Type: MINIBUS	10)	1 X 15 (SEATED) + 0 (STANDING)	
11)	Region: KING CETSHWAYO			
12.1	2207UV22074410055893 - KWAMBONAMBI TO MTUBATUBA FROM KWAMBONAMBI TAXI RANK IN REGIA STREET AT KWAMBONAMBI, GO DOWN THE ROAD (REGIA STREET), TURN RIGHT INTO P232, GO DOWN THE ROAD, TURN LEFT INTO N2 FREEWAY, PASS PENICUICK, TEZA, SAFARI, KWAMSANI. ALTERNATIVE: FROM KWAMBONAMBI TAXI RANK IN REGIA STREET AT KWAMBONAMBI, GO DOWN THE ROAD (REGIA STREET), TURN RIGHT INTO P232, GO DOWN THE ROAD, TURN LEFT ONTO N2 FREEWAY, PASS PENICUICK, TEZA, SAFARI, KWAMSANI, TURN RIGHT INTO R618, RIGHT INTO THE PLATZA RANK, OFFLOAD AND RETURN WITHOUT PASSENGERS.			
12.2	2207UV2207UV00055891 - SOKHULU TO KWAMBONAMBI FROM SOKHULU TAXI RANK, GO DOWN MAPHELANE ROAD, PASS CASOLINE SAW MILL, PASS MALANGA PAN, PASS QEDUSIZI BOTTLE STORE, GO ACROSS N2 FREEWAY, GO UP P232 ROAD, TURN LEFT TO REGIA STREET, GO DOWN THE ROAD TO KWAMBONAMBI TAXI RANK.			
12.3	2207UV2207W310055890 - KWAMBONAMBI TO RICHARDS BAY FROM KWAMBONAMBI TAXI RANK IN REGIA STREET AT KWAMBONAMBI, GO DOWN THE ROAD (REGIA STREET), TURN RIGHT TO P232, GO DOWN TURN LEFT TO N2 FREEWAY, GO DOWN PASS MPOSA, PASS ENSELENI, TURN LEFT TO D249, GO UP THE ROAD TURNING LEFT TO KRUGERRAND ROAD, GO DOWN TO CBD TAXI RANK AT RICHARDS BAY, OFFLOAD AND RETURN WITH PASSENGERS			
12.4	2207UV2207XJ10055888 - KWAMBONAMBI TO EMPANGENI			

FROM KWAMBONAMBI TAXI RANK IN REGIA STREET AT KWAMBONAMBI GO DOWN THE ROAD (REGIA STREET), TURN LEFT TO P232, GO UP THE ROAD TO P497, TURN RIGHT TO P511 TO BHUBHUBHU & MTHWANA THEN TURN BACK TO P497, AGAIN PASS ZONZA, MBABE & MABHUYENI, GO DOWN AND TURN TO R34, GO DOWN UKULA STREET, TURN RIGHT TO BIYELA STREET, TURN RIGHT TO MAIN STREET, GO TO A-RANK EMPANGENI, OFFLOAD AND RETURN WITH PASSENGERS.



LGKZNG33-2022-NOV

REGION: ALL

1)	Application	Number:	APP01	46254
----	-------------	---------	-------	-------

Applicant: SP MTHIYANE 3)

ID NO. 8810225596083

Association: KWAMBONAMBI LOCAL & LONG D. TAXI ASS.

Existing Licence Holder: NOT APPLICABLE 5)

ID NO. NOT APPLICABLE

Type of application: NEW OPERATING LICENCE 7)

Vehicle Type: MINIBUS 9) Region: KING CETSHWAYO 11)

2) Gazette Number: LGKZNG33-2022-NOV

4) Applicant Address: O BOX 3018 RICHARDS BAY

Existing Licence Holder Address: NOT APPLICABLE 6)

8) Operating Licence Number: NOTAVAILABLE

1 X 15 (SEATED) + 0 (STANDING) 10)

12.1 2207UV22074410055893 - KWAMBONAMBI TO MTUBATUBA

FROM KWAMBONAMBI TAXI RANK IN REGIA STREET AT KWAMBONAMBI, GO DOWN THE ROAD (REGIA STREET), TURN RIGHT INTO P232, GO DOWN THE ROAD, TURN LEFT INTO N2 FREEWAY, PASS PENICUICK, TEZA, SAFARI, KWAMSANI.

FROM KWAMBONAMBI TAXI RANK IN REGIA STREET AT KWAMBONAMBI, GO DOWN THE ROAD (REGIA STREET), TURN RIGHT INTO P232, GO DOWN THE ROAD, TURN LEFT ONTO N2 FREEWAY, PASS PENICUICK, TEZA, SAFARI, KWAMSANI, TURN RIGHT INTO R618, RIGHT INTO THE PLATZA RANK, OFFLOAD AND RETURN WITHOUT PASSENGERS.

12.2 2207UV2207UV00055891 - SOKHULU TO KWAMBONAMBI

FROM SOKHULU TAXI RANK, GO DOWN MAPHELANE ROAD, PASS CASOLINE SAW MILL, PASS MALANGA PAN, PASS QEDUSIZI BOTTLE STORE, GO ACROSS N2 FREEWAY, GO UP P232 ROAD, TURN LEFT TO REGIA STREET, GO DOWN THE ROAD TO KWAMBONAMBI TAXI RANK.

12.3 2207UV2207W310055890 - KWAMBONAMBI TO RICHARDS BAY

FROM KWAMBONAMBI TAXI RANK IN REGIA STREET AT KWAMBONAMBI, GO DOWN THE ROAD (REGIA STREET), TURN RIGHT TO P232, GO DOWN TURN LEFT TO N2 FREEWAY, GO DOWN PASS MPOSA, PASS ENSELENI, TURN LEFT TO D249, GO UP THE ROAD TURNING LEFT TO KRUGERRAND ROAD, GO DOWN TO CBD TAXI RANK AT RICHARDS BAY, OFFLOAD AND RETURN WITH PASSENGERS

12.4 2207UV2207XJ10055888 - KWAMBONAMBI TO EMPANGENI

> FROM KWAMBONAMBI TAXI RANK IN REGIA STREET AT KWAMBONAMBI GO DOWN THE ROAD (REGIA STREET), TURN LEFT TO P232, GO UP THE ROAD TO P497, TURN RIGHT TO P511 TO BHUBHUBHU & MTHWANA THEN TURN BACK TO P497, AGAIN PASS ZONZA, MBABE & MABHUYENI, GO DOWN AND TURN TO R54, GO DOWN UNLOCAS TREET, TURN RIGHT TO BY RIGHT TO MAIN STREET, GO TO A-RANK EMPANGENI, OFFLOAD AND RETURN WITH PASSENGERS.



LGKZNG33-2022-NOV

REGION: ALL

1) Application Number: APP0146255

Applicant: PS MHLONGO 3)

ID NO. 6911025605082

Association: KWAMBONAMBI LOCAL & LONG D. TAXI ASS.

Existing Licence Holder: NOT APPLICABLE 5)

ID NO. NOT APPLICABLE

Type of application: NEW OPERATING LICENCE 7)

Vehicle Type: MINIBUS 9) Region: KING CETSHWAYO 11)

12.2

4) Applicant Address:

O BOX 681 KWAMBONAMBI

Existing Licence Holder Address: NOT APPLICABLE 6)

8) Operating Licence Number: NOTAVAILABLE

Gazette Number: LGKZNG33-2022-NOV

1 X 13 (SEATED) + 0 (STANDING) 10)

12.1 2207UV22074410055893 - KWAMBONAMBI TO MTUBATUBA

> FROM KWAMBONAMBI TAXI RANK IN REGIA STREET AT KWAMBONAMBI, GO DOWN THE ROAD (REGIA STREET), TURN RIGHT INTO P232, GO DOWN THE ROAD, TURN LEFT INTO N2 FREEWAY, PASS PENICUICK, TEZA, SAFARI, KWAMSANI.

2)

FROM KWAMBONAMBI TAXI RANK IN REGIA STREET AT KWAMBONAMBI, GO DOWN THE ROAD (REGIA STREET), TURN RIGHT INTO P232, GO DOWN THE ROAD, TURN LEFT ONTO N2 FREEWAY, PASS PENICUICK, TEZA, SAFARI, KWAMSANI, TURN RIGHT INTO R618, RIGHT INTO THE PLATZA RANK, OFFLOAD AND RETURN WITHOUT PASSENGERS.

FROM SOKHULU TAXI RANK, GO DOWN MAPHELANE ROAD, PASS CASOLINE SAW MILL, PASS MALANGA PAN, PASS QEDUSIZI BOTTLE STORE, GO ACROSS N2 FREEWAY, GO UP P232 ROAD, TURN LEFT TO REGIA STREET, GO DOWN THE ROAD TO KWAMBONAMBI TAXI RANK.

12.3 2207UV2207W310055890 - KWAMBONAMBI TO RICHARDS BAY

2207UV2207UV00055891 - SOKHULU TO KWAMBONAMBI

FROM KWAMBONAMBI TAXI RANK IN REGIA STREET AT KWAMBONAMBI, GO DOWN THE ROAD (REGIA STREET), TURN RIGHT TO P232, GO DOWN TURN LEFT TO N2 FREEWAY, GO DOWN PASS MPOSA, PASS ENSELENI, TURN LEFT TO D249, GO UP THE ROAD TURNING LEFT TO KRUGERRAND ROAD, GO DOWN TO CBD TAXI RANK AT RICHARDS BAY, OFFLOAD AND RETURN WITH PASSENGERS

12.4 2207UV2207XJ10055888 - KWAMBONAMBI TO EMPANGENI

> FROM KWAMBONAMBI TAXI RANK IN REGIA STREET AT KWAMBONAMBI GO DOWN THE ROAD (REGIA STREET), TURN LEFT TO P232, GO UP THE ROAD TO P497, TURN RIGHT TO P511 TO BHUBHUBHU & MTHWANA THEN TURN BACK TO P497, AGAIN PASS ZONZA, MBABE & MABHUYENI, GO DOWN AND TURN TO R54, GO DOWN UNLOCAS TREET, TURN RIGHT TO BY RIGHT TO MAIN STREET, GO TO A-RANK EMPANGENI, OFFLOAD AND RETURN WITH PASSENGERS.



LGKZNG33-2022-NOV

REGION: ALL

Application Number: APP0146262

Applicant: PB MTHEMBU 3) ID NO. 6410105734086 Association: NOT AVAILABLE

Existing Licence Holder: NOT APPLICABLE 5)

ID NO. NOT APPLICABLE

Type of application: NEW OPERATING LICENCE 7)

Vehicle Type: OTHER 9)

Region: ETHEKWENI AND ILEMBE 11)

2) Gazette Number: LGKZNG33-2022-NOV

Applicant Address: 4) 620199 MTHEMBENI AREA NDWENDWE

Existing Licence Holder Address: NOT APPLICABLE 6)

Operating Licence Number: NOTAVAILABLE 8)

1 X 0 (SEATED) 10)

12.1

KZPRERC2888856 - SCHOLARS AND THEIR PERSONAL EFFECTS:
HOUSE NO.620199 MTHEBENI AREA TO OAKFORD PRIMARY SCHOOL
THE VEHICLE START AT HOME HOUSE NO.620199 MTHEBENI AREA WITH 4 LEARNERS TURN TO UNNAMED ROAD PROCEED PICK UP 4 LEARNERS AT
HOUSE NO.41021 PROCEED PICK UP 3 LEARNERS AT HOUSE NO.41026 PROCEED TURN LEFT PROCEED AND PICK UP 4 LEARNERS AT HOUSE
NO.41036 U-TURN PROCEED STRAIGHT PASS MAKHAWULA PRIMARY SCHOOL, TURN LEFT PASS OSINDISWENI HOSPITAL PROCEED PASS OAKFORD
VILLAGE AGRI-HUB PROCEED PASS MDUNGE TUCKSHOP PROCEED STRAIGHT TURN LEFT TO OAKFORD ROAD, PROCEED TURN RIGHT PROCEED
AND REACH OAKFORD PRIMARY SCHOOL AND DROP OFF ALL THE LEARNERS.
I THEN PARK THE VEHICLE NEXT TO SCHOOL AND WAIT FOR SCHOOL DEPARTURE AND I USE THE SAME ROUTE TO DROP OFF ALL LEARNERS AT
THEIR RESPECTIVE HOMES.



LGKZNG33-2022-NOV

REGION: ALL

Application Number: APP0146277

Applicant: ML SITHOLE 3) ID NO. 6006106035083 Association: NOT AVAILABLE 2) Gazette Number: LGKZNG33-2022-NOV

4) Applicant Address: E65ITHENDELE DRIVE NTUZUMA TOWNSHIP KWA MASHU

4359

Existing Licence Holder: NOT APPLICABLE **ID NO.** NOT APPLICABLE 5)

Existing Licence Holder Address: NOT APPLICABLE 6)

Type of application: NEW OPERATING LICENCE 7)

Vehicle Type: OTHER 9)

Operating Licence Number: NOTAVAILABLE 8) 1 X 0 (SEATED) 10)

Region: ETHEKWENI AND ILEMBE 11)

KZPRERC2888758 - SCHOLARS AND THEIR PERSONAL EFFECTS:

NO.E65 ITHENDELE DRIVE TO COLUMBIA PRIMARY SCHOOL

THE VEHICLE STARTS AT HOME HOUSE NO.E65 ITHENDELE DRIVE TURN LEFT PROCEED AND JOIN MAFUKUZELA ROAD PROCEED AND TURN RIGHT

TO MZINYANE DRIVE PROCEED AND TURN RIGHT TO INHLANHLA GROOVE AND PICK UP 3 LEARNERS AT HOUSE NO.C396 PROCEED TO HOUSE

NO.C409 AND PICK UP 2 LEARNERS, U-TURN TO MZINYANE DRIVE PROCEED AND TURN RIGHT TO IHOBE CRESCENT PROCEED STRAIGHT AND TURN

LEFT TO NDIMANDE ROAD AND PICK UP 3 LEARNER AT HOUSE NO.524 PROCEED STRAIGHT AND PICK UP 6 LEARNERS AT HOUSE NO.7851 PROCEED

STRAIGHT AND JOIN IMBOKODO DRIVE PROCEED STRAIGHT AND TURN RIGHT TO CURNICK NDLOVU HIGHWAY PROCEED STRAIGHT AND JOIN R102

CHRIS HANI ROAD AND TURN RIGHT TO NORTH COAST ROAD AND TURN RIGHT TO PRINCE MHLANGANO DRIVE THEN LEFT TO MATHERAN ROAD

AND REACH ST MICHAEL PRIIRARY SCHOOL AND DROP OFF 5 LEARNERS, PROCEED STRAIGHT TO HYACINTH ROAD PROCEED BACK TO R102 AND

TURN LEFT TO BLACKBURN ROAD THEN RIGHT TO MORNINGTON ROAD PROCEED AND REACH NORTHCREST PRIMARY SCHOOL AND DROP OFF 3

LEARNERS PROCEED TO MIMOSA ROAD THEN LEFT TO DALESTAN PLACE PROCEED TO BRIADENE PRIMARY SOHOOL AND DROP OFF 2 LEARNERS,

U-TURN TO DALESTAN PLACE THEN LEFT TO MIMOSA ROAD AND DROP OFF 1 LEARNER AT GREENWOOD PRIMARY SCHSOL PROCEED STRAIGHT

AND DROP OFF 3 LEARNERS AT COLUMBIA PRIMARY SCHOOL.

I THEN GO BACK HOME WAITING FOR SCHOOL DEPARTURE AND I USE THE SAME ROUTE TO DROP OFF ALL LEARNERS AT THEIR RESPECTIVE

HOMES.

HOMES



LGKZNG33-2022-NOV

REGION: ALL

Applicant: □ IKHWEZI BUS SERVICE (PTY) LTD ID NO. 1957/001045/07
Association: NOT AVAILABLE 3)

Existing Licence Holder: NOT APPLICABLE **ID NO.** NOT APPLICABLE 5)

Type of application: NEW OPERATING LICENCE 7)

Vehicle Type: BUS 9)

12.1

Region: UMGUNGUNDLOVU 11)

Gazette Number: LGKZNG33-2022-NOV 2)

Applicant Address: 231 ROYSTON ROAD WILLOWTON 4) PIETERMARITZBURG 3201

Existing Licence Holder Address: NOT APPLICABLE 6)

Operating Licence Number: NOTAVAILABLE 8)

1 X 66 (SEATED) + 15 (STANDING) 10)

KZPRERC2891698 - CHARTER SERVICE AND THEIR PERSONAL EFFECTS: FROM 231 ROYSTON ROAD IN PIETERMARITZBURG TO PRE-ARRANGED PICK-UP POINTS WITHIN THE PROVINCE OF KWAZULU NATAL AND RETURN.



LGKZNG33-2022-NOV

REGION: ALL

Application Number: APP0146312

Applicant: SA SHANGE 3) ID NO. 7305295561084 Association: NOT AVAILABLE

Existing Licence Holder: NOT APPLICABLE 5)

ID NO. NOT APPLICABLE

Type of application: NEW OPERATING LICENCE 7)

Vehicle Type: OTHER 9)

Region: ETHEKWENI AND ILEMBE 11)

2) Gazette Number: LGKZNG33-2022-NOV

4) **Applicant Address:** A 595 BHUBESI STREET UMLAZI

Existing Licence Holder Address: NOT APPLICABLE 6)

Operating Licence Number: NOTAVAILABLE 8)

1 X 0 (SEATED) 10)

12.1

KZPRERC2891845 - SCHOLARS AND THEIR PERSONAL EFFECTS:
HOUSE NO.AA595 BHUBESI STREET TO KHALIPHA SENIOR PRIMARY SCHOOL
THE VEHICLE STARTS AT HOME HOUSE NO.AA595 BHUBESI STREET WITH 2 LEARNERS AND TURN RIGHT PROCEED STRAIGHT AND TURN RIGHT TO
DINIZULU ROAD AND PICK UP 3 LEARNERS AT HOUSE NO.BB34 PROCEED STRAIGHT AND PICK UP 3 LEARNERS AT HOUSE NO.BB262 U-TURN TO
BHUBESI PLACE AND TURN RIGHT TO MKABAYI CLOSE AND PICK UP 3 LEARNERS AT HOUSE NO.88868 U-TURN TO BHUBESI PLACE PROCEED
STRAIGHT AND TURN LEFT TO MAJUBA PLACE AND PICK UP 4 LEARNERS PROCEED AND JOIN SIMBLANI DRIVE PROCEED STRAIGHT AND TURN LEFT
TO GRIFFITHS MXEGE HIGHWAY PROCEED STRAIGHT AND TURN RIGHT TO MASIMBONGE DRIVE THEN TURN RIGHT TO EMAFEZINI JUNIOR PRIMARY
SCHOOL U-TURN AND TURN RIGHT TO MASIMBONGE DRIVE PROCEED STRAIGHT AND TURN LEFT TO KHONTO CIRCLE PROCEED AND TURN RIGHT
TO SILWANENDLALA GROVE AND DROP OFF 9 LEARNERS AT KHALIPHA SENIOR PRIMARY SCHOOL AND THEN PARK THE VEHICLE AND WAIT FOR
SCHOOL DEPARTURE SCHOOL DEPARTURE I USE THE SAME ROUTE TO PICK UP ALL THE LEARNERS AND DROP THEM OFF AT THEIR HOMES.



LGKZNG33-2022-NOV

REGION: ALL

Application Number: APP0146375

Applicant: SB HLELA 3) ID NO. 7301105657089 Association: NOT AVAILABLE

Existing Licence Holder: NOT APPLICABLE **ID NO.** NOT APPLICABLE 5)

Type of application: NEW OPERATING LICENCE 7)

Vehicle Type: OTHER 9)

Region: ETHEKWENI AND ILEMBE 11)

2) Gazette Number: LGKZNG33-2022-NOV

4) **Applicant Address:** 10867 REDCLIFF AREA VERULAM DURBAN 4339

Existing Licence Holder Address: NOT APPLICABLE 6)

Operating Licence Number: NOTAVAILABLE 8)

1 X 0 (SEATED) 10)

12.1

KZPRERC2888121 - SCHOLARS AND THEIR PERSONAL EFFECTS:
HOUSE NO.10867 REDCLIFFE AREA TO UMHLOTI PRIMARY SCHOOL
THE VEHICLE STARTS AT HOME HOUSE NO.10867 REDCLIFFE AREA TURN LEFT TO BEGONIA DRIVE PROCEED STRAIGHT TURN LEFT TO VALLEY
VIEW DRIVE PICK UP 4 LEARNERS AT HOUSE NO.10620 PROCEED STRAIGHT PICK UP 4 LEARNERS AT HOUSE NO.10626 PROCEED PICK UP 4
LEARNERS AT HOUSE NO.10629 TURN RIGHT TO REDCLIFFE DRIVE PROCEED STRAIGHT AND PICK UP 3 LEARNERS AT HOUSE NO.10632 U-TURN TO
BEGONIA DRIVE PROCEED STRAIGHT PASS HUSTLE AND FLOW CUSTOMS PROCEED STRAIGHT TURN RIGHT TO TODD STREET PROCEED STRAIGHT
PASS THE OAKS FARM STALL PROCEED STRAIGHT TURN LEFT TO GARDEN STREET PROCEED STRAIGHT TURN LEFT TO OID MAIN ROAD TURN
RIGHT TO VINCENT DICKENSON ROAD PROCEED STRAIGHT TURN RIGHT TO MR99 ROUTE PROCEED TURN RIGHT TO BARRS FLAT ROAD PASS
BARRS PUBLIC PARK PROCEED STRAIGHT AND REACH UMHLOTI PRIMARY SCHOOL AND DROP OFF ALL LEARNERS.

I THEN PARK THE VEHICLE NEXT TO SCHOOL AND WAIT FOR SCHOOL DEPARTURE AND I USE THE SAME ROUTE TO DROP OFF ALL LEARNERS BACK
TO THEIR HOMES.

TO THEIR HOMES.

This gazette is also available free online at www.gpwonline.co.za



LGKZNG33-2022-NOV

REGION: ALL

1)	Application Nu	ımber: APP0146377
----	----------------	-------------------

Applicant: □ IKHWEZI BUS SERVICE (PTY) LTD ID NO. 1957/001045/07
Association: NOT AVAILABLE 3)

Existing Licence Holder: NOT APPLICABLE **ID NO.** NOT APPLICABLE 5)

Type of application: NEW OPERATING LICENCE 7)

Vehicle Type: BUS 9)

12.1

Region: UMGUNGUNDLOVU 11)

Gazette Number: LGKZNG33-2022-NOV 2)

Applicant Address: 231 ROYSTON ROAD WILLOWTON 4) PIETERMARITZBURG 3201

Existing Licence Holder Address: NOT APPLICABLE 6)

Operating Licence Number: NOTAVAILABLE 8)

1 X 66 (SEATED) + 15 (STANDING) 10)

KZPRERC2891698 - CHARTER SERVICE AND THEIR PERSONAL EFFECTS: FROM 231 ROYSTON ROAD IN PIETERMARITZBURG TO PRE-ARRANGED PICK-UP POINTS WITHIN THE PROVINCE OF KWAZULU NATAL AND RETURN.



LGKZNG33-2022-NOV

REGION: ALL

1) Application Number: APP0146413

Applicant: M JAINARAIN
 ID NO. 7308270204084

ID NO. 7308270204084

Association: PIESANG RIVER TRANSPORT SERVICES

5) Existing Licence Holder: NOT APPLICABLE ID NO. NOT APPLICABLE

7) Type of application: NEW OPERATING LICENCE

9) Vehicle Type: MINIBUS

11) Region: GREATER NORTH

2) Gazette Number: LGKZNG33-2022-NOV

4) Applicant Address: 3 HIGH STREET VERULAM 4339

6) Existing Licence Holder Address: NOT APPLICABLE

...........

8) Operating Licence Number: NOTAVAILABLE

10) 1 X 15 (SEATED) + 0 (STANDING)

12.1 2206LS2206LS00054209 - UMDLOTI TO DURBAN

FROM APPROVED RANK ON M27 (PREVIOUSLY ROAD 96) AT CALTEX GARAGE, M27 TO AN

ON-RAMP M4 SOUTH, LEFT M4 SOUTH UMHLANGA ROCKS DRIVE, LIGHTHOUSE ROAD, LEFT TANNAGER WAY, LAGOON DRIVE, LIGHTHOUSE ROAD ON-RAMP M4 SOUTH TO DURBAN, RIGHT ORDINANCE ROAD, BECOMING LEOPOLD STREET, RIGHT WARWICK AVENUE, RIGHT ALICE STREET, RIGHT GREY STREET, PRINCE EDWARD STREET TAXI RANK AND RETURN, LEFT FIELD STREET, RIGHT OLD FORT ROAD, LEFT M4, HENCE ALONG THE SAME WAY IN THE REVERSE DIRECTION.

12.2 2206LS2206LS00054210 - WATERLOO TO DURBAN

A) FROM AN APPROVED RANK IN CROCODILE ROAD, BAT ROAD, WOODPECKER ROAD, STIFANOT ROAD 20214, PYTHON ROAD, WOODPECKER ROAD TO ROAD M27, M24 OFF RAMP SOUTH ALONG M4, INTO STANGER STREET, RIGHT INTO ORDINANCE ROAD, INTO LEOPOLD STREET, RIGHT INTO ALICE STREET, RIGHT INTO GREY STREET, LEFT INTO PRINCE EDWARD STREET TAXI RANK.

B) FROM APPROVED TAXI RANK MDENI ROAD, CROCODILE ROAD TO ROAD 20250, LOVISA ROAD, ROAD 20214, STIFANOT ROAD, ROAD 20114, LILLY ROAD 20113; LEMON ROAD 2028, CROCODILE ROAD, PLUM STREET 20108, ON M27 TO M4 OFF – RAMP SOUTH ALONG M4 TO -FIRST ALTERNATIVE.

UMHLANGA ROCKS OFF-RAMP LEFT UMHLANGA ROCKS DRIVE, BECOMING LIGHTHOUSE ROAD, TANNAGER WAY, LAGOON DRIVE, LIGHTHOUSE ROAD M4 SOUTH.

SECOND ALTERNATIVE

M4 OFF-RAMP TO LA LUCIA MALL, LEFT INTO LINK ROAD, LEFT ARMSTRONG AVENUE, AND TURN AROUND AT THE TAXI RANK ON ARMSTRONG AVENUE, RIGHT LINK ROAD, RIGHT RODGE ROAD TO M4 ON-RAMP ALONG M4 INTO STANGER STREET, RIGHT ORDINANCE ROAD, INTO LEOPOLD STREET. RIGHT GREY STREET, LEFT INTO WARWICK AVENUE, RIGHT ALICE STREET, RIGHT GREY STREET, LEFT INTO PRINCE ALFRED STREET TAXI RANK.

RETURN ROUTE.

FROM PRINCE EDWARD STREET, LEFT INTO FIELD STREET, RIGHT INTO OLD FORT ROAD, LEFT INTO STANGER STREET INTO M4 AND PROCEED ALONG THE ALTERNATIVES SET OUT ABOVE IN REVERSE.

12.3 2206LS2206LS00054211 - WATERLOO TO VERULAM

(A). FROM AN APPROVED TAXI RANK IN CROCODILE ROAD, BAT ROAD, WOODPECKER ROAD, STIFANAT ROAD 20214, PYTHON ROAD, WOODPECKER ROAD TO M27 ALONG M27 TO THE TAXI RANK IN IRELAND STREET AND RETURN ALONG THE SAME ROUTE.

(B). FROM APPROVED TAXI RANK IN MDENI ROAD, CROCODILE ROAD, TO ROAD 20250, ROAD 2026, LOVISA ROAD, 2028, CROCODILE ROAD, PLUM STREET 20108, ON M27 ALONG M27 TO THE TAXI RANK IN IRELAND STREET AND RETURN ALONG THE SAME ROUTE.

FIRST ALTERNATIVE

FROM ANY OF THE ROUTES AS SET OUT IN PARAGRAPHS (A) AND (B) ALONG M27, TO LOTUS ROAD, TEMPLE VALLEY, GARLAND STREET, MOSS STREET, INTO IRELAND STREET TAXI RANK AND RETURN ALONG THE SAME ROUTE.

SECOND ALTERNATIVE

IRELAND TAXI RANK PROCEED TO SOUTH RIDGE, WATERLOO MPA WAYBRIDGE, M27 TO WATERLOO.

12.4 2206LS2206LS00054212 - WATERLOO TO PHOENIX PLAZA

(A) FROM AN APPROVED TAXI RANK IN CROCODILE ROAD, BAT ROAD, WOODPECKER ROAD, STIFANAT ROAD 20214, PYTHON ROAD, WOODPECKER ROAD TO M27 TO M4 ON RAMP SOUTH TO R79 OTTAWA R102 TO PHOENIX HIGHWAY, PROCEED ALONG PHOENIX HIGHWAY TO PHOENIX PLAZA TAXI RANK AND RETURN ALONG THE SAME ROUTE.

(B) FROM APPROVED TAXI RANK IN MDENI ROAD, CROCODILE ROAD, TO ROAD 2026, LOVISA ROAD 20214, STIFANAT ROAD, ROAD 20114, LILLY ROAD 20113, LEMON ROAD 2028, CROCODILE ROAD, PLUM STREET ON M27 TO M4 ON RAMP SOUTH TO R79, OTTAWA R102 TO PHOENIX HIGHWAY, PROCEED ALONG PHOENIX P1929 TAXI RANK AND RETURN ALONG THE SAME ROUTE.

12.5 2206LS2206LS00054213 - PIESANG TO KWAMASHU STATION

FROM RANK ON ROAD 108466 (NEW ROAD) LEFT INTO ITHENDELE DRIVE INTO NYALA ROAD, LEFT INTO SIBISI ROAD, RIGHT BHEJANE ROAD, RIGHT MALANDELA ROAD TO RANK AND RETURN ALONG THE SAME ROUTE.

12.6 2206LS2206LS00054214 - PIESANG TO DURBAN

FROM RANK ROAD 108466 (NEW ROAD) LEFT DALMENY ROAD, LEFT NTUZUMA ACCESS ROAD BECOMING ROAD 102 UMNGENI ROAD, SOLDIERS WAY TO SOLDIERS WAY TAXI RANK, RIGHT INTO FIELD STREET, LEFT INTO LEOPOLD STREET TO CENTENARY ROAD RANK.

FROM RANK ROAD 108466 (NEW ROAD), LEFT DALMENY ROAD, LEFT NTUZUMA ACCESS ROAD RIGHT BECOMING R102, M25, RIGHT ALONG N2 TO N2 OFF RAMP WITH INANDA ROAD, LEFT M21 INANDA ROAD THROUGH SPRINGFIELD PARK, RIGHT NORTH COAST ROAD, BECOMING UMNGENI ROAD, RIGHT LEOPOLD STREET WARWICK AVENUE TO CENTENARY ROAD TAXI RANK. (NO PICKING UP OF PASSENGERS ALONG UMNGENI ROAD).

FROM RANK ROAD 108466 (NEW ROAD), LEFT DALMENY ROAD LEFT NTUZUMA ACCESS ROAD BECOMING ROAD 102 M25, RIGHT N2 ALONG N2 TO ITS OFF RAMPWITH M21 AND UMNGENI LEFT M19, INTO UMNGENI M19 CONNAUGHT BRIDGE, UMNGENI ROAD SOLDIERS WAY TAXI RANK, RIGHT INTO FIELD STREET, LEFT INTO LEOPOLD STREET, WARWICK AVENUE TO CENTENARY ROAD TAXI RANK.(NO PICKING UP OF PASSENGERS ALONG UMNGENI ROAD).

12.9

22064S22064S00050291 - MONTFORD TO MONTFORD

MONTFORD SHOPPING COMPLEX



GAZETTE

LGKZNG33-2022-NOV

REGION: ALL

Application Number: APP0146469 Gazette Number: LGKZNG33-2022-NOV 1) 2) 3) Applicant: R MOONSAMY 4) Applicant Address: 6 KINGSIDE PLACE ID NO. 7204295126081 Association: CHATSWORTH MINIBUS ASSOCIATION CANESIDE **PHOENIX** 4068 **Existing Licence Holder:** NOT APPLICABLE **ID NO.** NOT APPLICABLE **Existing Licence Holder Address:** 5) 6) NOT APPLICABLE Type of application: NEW OPERATING LICENCE Operating Licence Number: LKNKZN0151409 7) 8) Vehicle Type: MINIBUS TAXI 1 X 9-16 (SEATED) + 0 (STANDING) 9) 10) Region: NINGIZMU 2 11) 12.1 22064X21004R00050283 - CHATSWORTH TO DURBAN METRO 22064X21004R00050283 - CHATSWORTH TO DURBAN ME I HO FROM PRIVATE RANKING FACILITIES : CHECKERS CENTRE IN JOYHURST STREET TO SHALLCROSS RIDGE CENTRE IN LINK ROAD, TURN RIGHT INTO JOYHURST STREET, TURN RIGHT INTO CHATSWORTH CIRCLE, LEFT INTO CROFTDENE DRIVE, RIGHT INTO MONTDENE DRIVE, LEFT INTO ROAD 702, LEFT INTO ROAD 701, RIGHT INTO ROAD 751, RIGHT INTO MOORCROSS DRIVE, RIGHT INTO CROSSMOOR DRIVE, LEFT INTO MOORCROSS DRIVE, RIGHT INTO CROSSMOOR DRIVE, LEFT INTO MOORCROSS DRIVE, RIGHT INTO KLARAWATER ROAD, RIGHT INTO LINK ROAD, UP UNTIL SHALLCROSS RIDGE CENTRE AND RETURN ALONG THE SAME ROUTE TO CHECKERS CENTRE IN JOYHURST STREET. 12.2 22064X22064X00050284 - CHATSWORTH TOWN CENTRE TO CHATSWORTH RIGHT BHAKTIVEDANTA SWAMI CIRCLE, RIGHT INTO MAIN STREET, DIRECT INTO FLORENCE NIGHTINGALE DRIVE, LEFT INTO SUNSET AVENUE, LEFT INTO ERICA AVENUE, RIGHT INTO SYRINGA AVENUE, LEFT INTO WOOHURST DRIVE, RIGHT INTO COLLIER AVENUE, LEFT INTO CHATSWORTH MAIN ROAD, AND PROCEED TO LOTUS GARAGE AND RETURN ALONG THE FORWARD ROUTE IN REVERSE TO CHECKERS CENTRE IN JOYHURST STREET. 12.3 22064X22064X00050285 - CHATSWORTH TO CHATSWORTH RIGHT INTO JOYHURST STREET, RIGHT INTO CHATSWORTH CIRCLE, LEFT INTO CROFTDENE DRIVE, RIGHT INTO SILVERGLEN DRIVE, DIRECT INTO BULL-BULL DRIVE, LEFT INTO HAVENSIDE DRIVE, LEFT INTO SUMMERFIELD ROAD, LEFT INTO PELICAN DRIVE, LEFT INTO SILVERGLEN DRIVE, AND PROCEED INTO SILVERGLEN SHOPPING MALL AND RETURN ALONG THE FORWARD ROUTE IN REVERSE TO CHECKERS IN JOYHURST STREET. 12.4 22064X21004R00050286 - CHECKERS CENTRE IN JOYHURST STREET IN CHATSWORTH, TO DURBAN FROM CHECKERS CENTRE IN JOYHURST STREET, CHATSWORTH, RIGHT INTO MAIN STREET, LEFT INTO CHATSDENE STREET, RIGHT INTO FLORENCE NIGHTINGALE DRIVE, LEFT INTO HIGGINSON HIGHWAY, RIGHT INTO CROSSMOOR DRIVE, LEFT INTO MOORCROSS DRIVE, LEFT INTO ROAD 1124 UP UNTIL THE CORNER WITH KLAARWATER DRIVE, AND RETURN ALONG ROAD 1124, LEFT INTO MOORCROSS DRIVE, INTO ARENA PARK DRIVE, RIGHT INTO MOORTON DRIVE, LEFT INTO ROAD 501, LEFT INTO ROAD 701, RIGHT INTO 702, RIGHT INTO ROAD 502, LEFT INTO ROAD 501, RIGHT INTO ARENA PARK DRIVE, LEFT INTO CHATSWORTH CIRCLE, RIGHT INTO MAIN STREET, INTO ROAD 301, RIGHT INTO WOODHURST DRIVE, INTO COLLIER AVENUE, RIGHT INTO CHATSWORTH MAIN ROAD, INTO PELICAN DRIVE, LEFT INTO HAVENSIDE DRIVE, RIGHT INTO IMPALA DRIVE, RIGHT INTO HIGGINSON HIGHWAY, INTO GRIMBYS ROAD, LEFT INTO SOUTH COAST ROAD, RIGHT INTO SOUTHERN FREEWAY, LEFT INTO MOORE ROAD, RIGHT INTO WARWICK AVENUE, RIGHT INTO ALICE STREET, RIGHT INTO SOLDIERS WAY, RIGHT INTO PINE STREET RANK NO. 84 OR ALTERNATIVELY INTO ALBERT STREET, THEN LEFT INTO PRINCE EDWARD STREET INTO RANK 116 AND RETURN ALONG PRINCE ALFRED, INTO SMITH STREET, TO SOUTHERN FREEWAY AND RETURN ALONG THE FORWARD ROUTE IN REVERSE. SMITH STREET, INTO SOUTHERN FREEWAY AND RETURN ALONG THE FORWARD ROUTE IN REVERSE 22064X21004R00050287 - CHECKERS CENTRE IN JOYHURST STREET IN CHATSWORTH, TO DURBAN: 12.5 FROM CHECKERS CENTRE IN JOYHURST STREET, CHATSWORTH, RIGHT INTO MAIN STREET, LEFT INTO CHATSDENE STREET, RIGHT INTO FLORENCE NIGHTINGALE DRIVE, LEFT INTO HIGGINSON HIGHWAY, RIGHT INTO CROSSMOOR DRIVE, LEFT INTO MOORCROSS DRIVE, LEFT INTO ROAD 1124 UP UNTIL THE CORNER WITH KLAARWATER DRIVE, AND RETURN ALONG ROAD 1124, LEFT INTO MOORCROSS DRIVE, INTO ARENA PARK DRIVE, RIGHT INTO MOORTON DRIVE, LEFT INTO ROAD 501, LEFT INTO ROAD 501, LEFT INTO ROAD 501, RIGHT INTO ROAD 502, RIGHT INTO ROAD 502, RIGHT INTO MOORTON DRIVE, LEFT INTO CHATSWORTH CIRCLE, RIGHT INTO MAIN STREET, INTO ROAD 301, RIGHT INTO WOODHURST DRIVE, INTO COLLIER AVENUE, RIGHT INTO CHATSWORTH MAIN ROAD, INTO PELICAN DRIVE, LEFT INTO HAVENSIDE DRIVE, RIGHT INTO MORDE ROAD, RIGHT INTO GIRMEYS ROAD, LEFT INTO SOUTH ROAD, SOUTHERN FREEWAY, LEFT INTO MOORE ROAD, RIGHT INTO WARWICK AVENUE, RIGHT INTO ALICE STREET, RIGHT INTO SOLDIERS WAY, RIGHT INTO PINE STREET RANK NO. 84 OR ALTERNATIVELY INTO ALBERT STREET, THEN LEFT INTO PRINCE EDWARD STREET INTO RANK 116 AND RETURN ALONG PRINCE ALFRED, INTO SMITH STREET, INTO SOUTHERN FREEWAY AND RETURN ALONG THE FORWARD ROUTE IN REVERSE. SMITH STREET, INTO SOUTHERN FREEWAY AND RETURN ALONG THE FORWARD ROUTE IN REVERSE 21004R21004R00050288 - RESTRICTIONS 12.6 ROUTE 5 (FROM CHECKERS CENTRE IN JOYHURST STREET IN CHATSWORTH, TO DURBAN) IS LIMITED TO 300 VEHICLES PER DAY TO BE IDENTIFIED BY THE TAXI ASSOCIATION BY MEANS OF AN OPERATIONAL SCHEDULE WHICH MUST BE SUBMITTED TO THE BOARD AND THE METRO POLICE ON A MONTHLY BASIS OR WHEN A CHANGE OCCURS. 22064X2202J000050289 - 6.CHATSWORTH TO MOBENI HEIGHTS
FROM RANK NO 80 AT R. K. KHANS HOSPITAL IN CHATSWORTH CIRCLE TO MOBENI HEIGHTS SHOPPING CENTRE IN IMPALA DRIVE, RIGHT INTO CHATSWORTH CIRCLE, RIGHT INTO FLORENCE NIGHTINGALE DRIVE, RIGHT INTO WESTCLIFF DRIVE, DIRECT INTO PELICAN DRIVE, RIGHT INTO 12.7 HAVENSIDE DRIVE, RIGHT INTO IMPALA DRIVE, INTO MOBENI HEIGHTS SHOPPING CENTRE AND RETURN ALONG THE FORWARD ROUTE IN REVERSE TO R. K. KHAN HOSPITAL IN CHATSWORTH CIRCLE. 12.8 22064X22064X00050290 - CHATSWORTH CIRCLE TO CHATSWORTH RIDGE CENTRE. FROM RANK NO. 80 AT R. K. KHANS HOSPITAL IN CHATSWORTH CIRCLE TO CHATSWORTH RIDGE CENTRE IN LINK ROAD, LEFT INTO CHATSWORTH CIRCLE, LEFT INTO CROFTDENE DRIVE, RIGHT INTO MONTDENE DRIVE, LEFT INTO ROAD 702, LEFT INTO ROAD 701, RIGHT INTO ROAD 751, RIGHT INTO MOORTON DRIVE, LEFT INTO ARENA PARK DRIVE, DIRECT INTO MOORCROSS DRIVE, RIGHT INTO CROSSMOOR DRIVE, LEFT INTO MOORCROSS DRIVE, RIGHT INTO CROSSMOOR DRIVE, LEFT INTO MOORCROSS DRIVE, RIGHT INTO KLAARWATER ROAD, RIGHT INTO LINK ROAD, PROCEED TO CHATSWORTH RIDGE CENTRE AND RETURN ALONG THE FORWARD ROUTE IN REVERSE TO R. K. KHANS HOSPITAL IN CHATSWORTH CIRCLE.

FROM RANK NO. 113 AT MONTFORD SHOPPING COMPLEX TO SEVEN TANKS, LEFT INTO ROAD 701, RIGHT INTO ROAD 702, RIGHT INTO ROAD 704, RIGHT INTO NATURE RESERVE ROAD, PROCEED TO SEVEN TANKS AND RETURN ALONG THE FORWARD ROUTE IN REVERSE TO RANK NO. 113 AT



LGKZNG33-2022-NOV

REGION: ALL

Application Number: APP0145852

Applicant: S RAMLALL 3) ID NO. 7704305177081 Association: NOT AVAILABLE

5)

7)

2) Gazette Number: LGKZNG33-2022-NOV

4) **Applicant Address:** 49 CENTRE ROAD BLOCK 15 FLAT 115 NEWLANDS WEST DURBAN

Existing Licence Holder Address: NOT APPLICABLE Existing Licence Holder: NOT APPLICABLE 6) **ID NO.** NOT APPLICABLE

Type of application: NEW OPERATING LICENCE Operating Licence Number: NOTAVAILABLE 8)

Vehicle Type: OTHER 1 X 0 (SEATED) 9) 10) Region: ETHEKWENI AND ILEMBE

11) 12.1

KZPRERC2892237 - SCHOLARS AND THEIR PERSONAL EFFECTS:
HOUSE NO.49 CENTER ROAD, BLOCK 15 FLAT 115 TO PARLOCK PRIMARY SCHOOL
THE VEHICLE STARTS AT HOME HOUSE NO.49 CENTER ROAD, BLOCK 15 FLAT 115, WITH 3 LEARNERS THEN TURN RIGHT PROCEED STRAIGHT THEN
RIGHT TO HAVENSIDE ROAD AND PICK UP 2 LEARNERS AT HOUSE NO.18, U-TURN LEFT TO CENTER ROAD PROCEED AND TURN TO HIPPO ROAD AND
PICK UP 3 LEARNERS AT HOUSE NO.89 PROCEED AND TURN LEFT TO RINGSIDE PLACE AND PICK UP 2 LEARNERS AT HOUSE NO.35, U-TURN TO
HIPPO ROAD PROCEED AND JOIN JOYCE ROAD PROCEED AND TURN RIGHT TO INANDA ROAD THEN LEFT TO PARLOCK DRIVE PROCEED THEN LEFT
TO CARDEN CRESCENT THER RIGHT TO AMLOCK DRIVE AND REACH PARLOCK PRIMARY SCHOOL AND DROP OFF ALL LEARNERS.
I THEN PARK THE VEHICLE NEXT TO SCHOOL WAITING FOR SCHOOL DEPARTURE AND I USE THE SAME ROUTE TO DROP OFF ALL LEARNERS TO
THEIR RESPECTIVE HOMES.



LGKZNG33-2022-NOV

REGION: ALL

Application Number: APP0146497

Applicant: JS NOMBIKA 3) ID NO. 8012215285088
Association: NOT AVAILABLE

Existing Licence Holder: NOT APPLICABLE 5)

ID NO. NOT APPLICABLE

Type of application: NEW OPERATING LICENCE 7)

Vehicle Type: OTHER 9)

Region: ETHEKWENI AND ILEMBE 11)

2) Gazette Number: LGKZNG33-2022-NOV

4) **Applicant Address:** O BOX 672 UMKOMAAS

Existing Licence Holder Address: NOT APPLICABLE 6)

Operating Licence Number: NOTAVAILABLE 8)

1 X 0 (SEATED) 10)

KZPRERC2888611 - SCHOLARS AND THEIR PERSONAL EFFECTS:
HOUSE NO.20 NYONIKAYIPHUMULI ROAD TO SCOTTBURG PRIMARY SCHOOL
THE VEHICLE STARTS AT HOME HOUSE NO.20 NYONIKAYIPHUMULI TURN RIGHT TO NYONIKAYIPHUMULI ROAD PROCEED STRAIGHT TURN LEFT TO
SIBHAKADA ROAD PROCEED STRAIGHT PICK UP 2 LEARNERS AT HOUSE NO.58 PROCEED STRAIGHT PICK UP 1 LEARNER AT HOUSE NO.60 PROCEED
TURN LEFT TO SIDIYA ROAD PROCEED PICK UP 3 LEARNERS AT HOUSE NO.64 PROCEED STRAIGHT AND PICK UP 2 LEARNERS AT HOUSE NO.66 UTURN TO NYONIKAYIPHUMULI ROAD PROCEED STRAIGHT TURN RIGHT TO SIDIYA HIGHWAY PROCEED TURN RIGHT TO 197 PROCEED STRAIGHT
PASS DEEKAY LOUNGE PROCEED STRAIGHT PASS ANNIES FURNISHERS STORE PROCEED STRAIGHT TOAS RANSON TIMBER AND HARDWARE
PROCEED STRAIGHT TURN LEFT PROCEED STRAIGHT PASS DYNAMIC NET LOGISTICS PROCEED STRAIGHT TO JOIN MILL ROAD PROCEED STRAIGHT
TO JOIN DUDUUDU ROAD PROCEED STRAIGHT TURN RIGHT TO JOIN R102 PROCEED STRAIGHT TURN LEFT PROCEED STRAIGHT TURN LEFT AGAIN TO
JOIN ARTH STREET PROCEED STRAIGHT TURN LEFT TO PRISKINE STREET PROCEED STRAIGHT TURN RIGHT TO ALLEN STREET PROCEED
STRAIGHT AND REACH SCOTTBURG PRIMARY SCHOOL AND DROP OFF ALL LEARNERS.

I THEN RETURN HOME AND WAIT FOR SCHOOL DEPARTURE AND I USE THE SAME ROUTE TO DROP OFF ALL LEARNERS AT THEIR RESPECTIVE
HOMES. 12.1

HOMES.

This gazette is also available free online at www.gpwonline.co.za



LGKZNG33-2022-NOV

REGION: ALL

Applicant: ZBB SYED 3)

ID NO. 8312180025083

Association: DOLPHIN COAST TAXI OWNERS ASSOCIATION

Existing Licence Holder: S NAIDOO 5)

ID NO. 8210195263089

Vehicle Type: MINIBUS

2) Gazette Number: LGKZNG33-2022-NOV

4) Applicant Address: **VERULAM**

Existing Licence Holder Address: PO BOX 513 6)

VERULAM KWA ZULU NATAL

4340

Operating Licence Number: LGKZN0903000797 8)

1 X 14 (SEATED) + 0 (STANDING) 10)

Region: ILEMBE 11)

7)

9)

12.1

Type of application: DECEASED TRANSFER

2100JU2206LS10047557 - SHAKASKRAAL - TONGAAT
BALLITO VIA SHAKASKRAAL TO TONGAAT
FROM BALLITO BUSINESS PARK TAXI RANK (PICK UP PASSENGERS) JOIN R102 SHAKASKRAAL (PICKING UP AND DROPPING OFF)
UMHLALI,SHAKAHEAD,COMPENSATION AND FRASERS AND DROPPING OFF IN TOWN CENTRE AT TONGAAT TAXI RANK AND RETURN ALONG SAME
ROUTE TO FRASERS,SHAKASHEAD,COMPENSATION ,UMHLALI, SHAKASKRAAL AND FINALLY TO BALLITO BUSINESS PARK TAXI RANK.

12.2

2206LS2206LS00047558 - BALLITO TO TONGAAT
FROM BALLITO BUSINESS PARK, NORTH ALONG N2,MR474,SHEFFIELD DRIVE, OCEAN DRIVE, DOLPHIN CRESCENT, COMPENSATION BEACH ROAD,
BALLITO DRIVE,M4 SOUTH, ZIMBAL(PICK AND DROP) AND FINALLY ALONG WATSON HIGHWAY TO TONGAAT TOWN CENTRE FOR DROP OFF AND
RETURN ALONG THE SAME ROUTE.

12.3 2206LS2206LS00047564 - BALLITO TO DRIEFONTEIN

FROM BALLITO BUSINESS PARK TAXI RANK, PICK UP, SHAKASKRAAL TAXI RANK TO DRIEFONTEIN (DROP OFF AND PICK UP) AND RETURN ALONG SAME ROUTE TO BALLITO BUSINESS PARK TAXI RANK.

2206LS2206LS00047565 - BALLITO TO GLENDALE
FROM BALLITO BUSINESS PARK,PICKING UP AND DROPPING OFF ALONG N2, SHAKASHEAD, UMHLALI, BHIDAKHONA PRIMARY, GLENDALE SAPS AND
RETURN ALONG SAME ROUTE TO BALLITO BUSINESS PARK PICKING UP & DROPPING OFF ALONG THE ROAD. 12.4

12.5 2206LS22027Q10047560 - BALLITO TO STANGER

FROM BALLITO BUSINESS PARK TAXI RANK (PICK & DROP), ZIMBALI ENTRANCE, BALIITO DRIVE, COMPENSATION BEACH ROAD, DOLPHIN CRESCENT, OCEAN DRIVE, SHEFFIELD DRIVE, MR474,N2 TO SHAKA'S HEAD,R102,UMHLALI VILLAGE,R102 TO SHAKA KRAAL, NKOBONGO TOWNSHIP,GLENDALE,R102 TO ETETE TOWNSHIP, SHAVIN'S TRANING STORE, R102 TO STANGER TOWN CENTRE AND RETURN ALONG SAME ROUTE TO BALLITO BUSINESS PARK TAXI RANK.



LGKZNG33-2022-NOV

REGION: ALL

1)	Applica	ation Number: AF	-0146512

3) Applicant: ZBB SYED ID NO. 8312180025083

Association: DOLPHIN COAST TAXI OWNERS ASSOCIATION

Existing Licence Holder: S NAIDOO 5)

ID NO. 8210195263089

2) Gazette Number: LGKZNG33-2022-NOV

4) Applicant Address: VERULS 4340

Existing Licence Holder Address: PO BOX 513 6)

VERULAM

KWA ZULU NATAL

4340

Operating Licence Number: LGKZN0903000799 8)

1 X 15 (SEATED) + 0 (STANDING) 10)

Vehicle Type: MINIBUS 9) Region: ILEMBE 11)

7)

12.1

Type of application: DECEASED TRANSFER

2100JU2206LS10047557 - SHAKASKRAAL - TONGAAT
BALLITO VIA SHAKASKRAAL TO TONGAAT
FROM BALLITO BUSINESS PARK TAXI RANK (PICK UP PASSENGERS) JOIN R102 SHAKASKRAAL (PICKING UP AND DROPPING OFF)
UMHLALI,SHAKAHEAD,COMPENSATION AND FRASERS AND DROPPING OFF IN TOWN CENTRE AT TONGAAT TAXI RANK AND RETURN ALONG SAME
ROUTE TO FRASERS,SHAKASHEAD,COMPENSATION,UMHLALI, SHAKASKRAAL AND FINALLY TO BALLITO BUSINESS PARK TAXI RANK.

2206LS2206LS00047558 - BALLITO TO TONGAAT
FROM BALLITO BUSINESS PARK, NORTH ALONG N2,MR474,SHEFFIELD DRIVE, OCEAN DRIVE, DOLPHIN CRESCENT, COMPENSATION BEACH ROAD,
BALLITO DRIVE,M4 SOUTH, ZIMBAL (PICK AND DROP) AND FINALLY ALONG WATSON HIGHWAY TO TONGAAT TOWN CENTRE FOR DROP OFF AND
RETURN ALONG THE SAME ROUTE. 12.2

12.3 2206LS2206LS00047564 - BALLITO TO DRIEFONTEIN

FROM BALLITO BUSINESS PARK TAXI RANK, PICK UP, SHAKASKRAAL TAXI RANK TO DRIEFONTEIN (DROP OFF AND PICK UP) AND RETURN ALONG SAME ROUTE TO BALLITO BUSINESS PARK TAXI RANK.

12.4

2206LS2206LS00047565 - BALLITO TO GLENDALE
FROM BALLITO BUSINESS PARK,PICKING UP AND DROPPING OFF ALONG N2, SHAKASHEAD, UMHLALI, BHIDAKHONA PRIMARY, GLENDALE SAPS AND
RETURN ALONG SAME ROUTE TO BALLITO BUSINESS PARK PICKING UP & DROPPING OFF ALONG THE ROAD.

12.5 2206LS22027Q10047560 - BALLITO TO STANGER

FROM BALLITO BUSINESS PARK TAXI RANK (PICK & DROP), ZIMBALI ENTRANCE, BALIITO DRIVE, COMPENSATION BEACH ROAD, DOLPHIN CRESCENT, OCEAN DRIVE, SHEFFIELD DRIVE,MR474,NZ TO SHAKA'S HEAD,R102,UMHLALI VILLAGE,R102 TO SHAKA KRAAL, NKOBONGO TOWNSHIP,GLENDALE,R102 TO ETETE TOWNSHIP, SHAVIN'S TRANING STORE, R102 TO STANGER TOWN CENTRE AND RETURN ALONG SAME ROUTE TO BALLITO BUSINESS PARK TAXI RANK.



LGKZNG33-2022-NOV

REGION: ALL

Application Number: APP0146519

3) Applicant: CJ PHIRI

ID NO. 7906260314084
Association: THUTHUKANI TAXI OWNERS ASSOCIATION

Existing Licence Holder: SE PHIRI 5)

ID NO. 7609275419084

2) Gazette Number: LGKZNG33-2022-NOV

4) **Applicant Address:** C 1155 TOTTENHAM RD PARGATE

VERULAM 4400

Existing Licence Holder Address: 6)

PO BOX 2158 VERULAM **DURBAN** KWAZULU-NATAL

Type of application: DECEASED TRANSFER Operating Licence Number: LGKZN1403002248 7) 8)

Vehicle Type: MINIBUS 1 X 15 (SEATED) + 0 (STANDING) 9) 10)

Region: GREATER NORTH 11)

12.1 2206LS2206LS00053203 - VERULAM TO NDWEDWE COURT

2206LS2206LS00053203 - VEHULAM TO NDWEDWE COURT:
FROM POINT A IRELAND STREET TAXI RANK IN VERULAM TURNING RIGHT AT THE ROBOT TO TODD STREET, LOADING AND OFF-LOADING, PROCEED
TO P98 LOADING AND OFF-LOADING TURN RIGHT TO P713 LOADING AND OFF-LOADING TURNING RIGHT TO D1515 LOADING AND OFF-LOADING,
PROCEED TO NTAPHUKA PRIMARY SCHOOL POINT B, FROM NTAPHUKA PRIMARY, TURN RIGHT TO D1651, TURN RIGHT TO D1649 LOADING AND OFFLOADING TO REACH NDODEMBI PRIMARY SCHOOL AND RETURN TO POINT B NTAPHUKA PRIMARY SCHOOL LOADING AND OFF-LOADING, FROM
POINT B NTAPHUKA, TURN LEFT TO D1515 LOADING AND OFF-LOADING, PROCEED TO REACH P713, TURN RIGHT LOADING AND OFF-LOADING,
PROCEED THROUGH P713 TO REACH P100 NAD TURN LEFT ON P100 LOADING AND OFF-LOADING, PROCEED TO REACH POINT C NOWEDWE MAGISTRATE COURT AND RETURN ON THE SAME ROUTE LOADING AND OFF-LOADING TO REACH POINT A IRELAND STREET TAXI RANK IN VERULAM.

12.2 2206LS2206LS00053204 - VERULAM TO BUFFELSDRAAI:

2206LS2206LS00053204 - VENULAM TO BUFFELSDHAAI:
FROM IRELAND STREET TAXI RANK TURN RIGHT AT THE ROBOT TO TODD STREET, LOADING AND OFF-LOADING, TURN LEFT TO OAKLANDS DRIVE
LOADING, TURN RIGHT TO WESTBROOK DRIVE, LOADING AND OFF-LOADING, PROCEED TO FIREWOOD ROAD LOADING AND OFF-LOADING, TURN
RIGHT TO REDCLIFFE DRIVE LOADING AND OFF-LOADING, TURN LEFT SPORTS WAY, RIGHT OAK DRIVE, RIGHT REDCLIFFE DRIVE LEFT TO P521
LOADING AND OFF-LOADING, PROCEED STRAIGHT TO REACH P93 AND RETURN ON THE SAME ROUTE LOADING AND OFF-LOADING TO REACH POINT A IRELAND STREET TAXI RANK IN VERULAM.

12.3

2206LS2206LS00053206 - NGONWENI/THUBALETHU TO VERULAM:
FROM IRELAND STREET TAXI RANK IN VERULAM TURN RIGHT AT THE ROBOT TO TODD STREET, LOADING AND OFF-LOADING, PROCEED TO P98
LOADING AN OFF-LOADING PASS OSINDISWENI HOSPITAL, PROCEED PASS THUMBELA PRIMARY SCHOOL WITH P98 TURN RIGHT D33 PROCEED TO
REACH P100 AND TURN RIGHT P100 LOADING AND OFF-LOADING, PROCEED WITH P100 TO REACH THUBALETHU HIGH SCHOOL, TURN AROUND AT
THUBELETHU ON THE SAME ROUTE LOADING AND OFF-LOADING TO IRELAND STREET TAXI RANK IN VERULAM.

12.4

2206LS2206LS00053207 - VERULAM TO HAZELMERE DAM:
FROM IRELAND STREET TAXI RANK TURN LEFT AT THE ROBOT TO MOSS STREET, LOADING AND OFF-LOADING, TURN RIGHT TO SHALMAR ROAD/P79
PROCEED TO P100 LOADING AND OFF-LOADING TURN LEFT TO P530 AND PROCEED TO P239 LOADING AND OFF-LOADING UNTIL YOU REACH THE
DAMS GATE AND RETURN BACK ON THE SAME ROUTE LOADING AND OFF-LOADING TO REACH IRELAND STREET TAXI RANK.

12.4



GAZETTE

LGKZNG33-2022-NOV

REGION: ALL

1)	Application Number: APP0146520	2)	Gazette Number: LGKZNG33-2022-NOV	
3)	Applicant: CJ PHIRI ID NO. 7906260314084 Association: THUTHUKANI TAXI OWNERS ASSOCIATION	4)	Applicant Address: 5 CORONATION RD MITCHEL PARK TONGAAT	
5)	Existing Licence Holder: SE PHIRI ID NO. 7609275419084	6)	4400 Existing Licence Holder Address: PO BOX 2158 VERULAM DURBAN KWAZULU-NATAL	
7)	Type of application: DECEASED TRANSFER	8)	4340 Operating Licence Number: LGKZN1403002249	
9)	Vehicle Type: MINIBUS	10)	1 X 15 (SEATED) + 0 (STANDING)	
11)	Region: GREATER NORTH	10,	(0225) (0120)	
12.1	2206LS2206LS00053203 - VERULAM TO NDWEDWE COURT: FROM POINT A IRELAND STREET TAXI RANK IN VERULAM TURNING RIGHT AT THE ROBOT TO TODD STREET, LOADING AND OFF-LOADING, PROCEED TO P98 LOADING AND OFF-LOADING TURN RIGHT TO P713 LOADING AND OFF-LOADING TURNING RIGHT TO D1515 LOADING AND OFF-LOADING, PROCEED TO NTAPHUKA PRIMARY SCHOOL POINT B, FROM NTAPHUKA PRIMARY, TURN RIGHT TO D1651, TURN RIGHT TO D1649 LOADING AND OFF- LOADING TO REACH NDODEMBI PRIMARY SCHOOL AND RETURN TO POINT B NTAPHUKA PRIMARY SCHOOL LOADING AND OFF-LOADING, FROM POINT B NTAPHUKA, TURN LEFT TO D1515 LOADING AND OFF-LOADING, PROCEED TO REACH P713, TURN RIGHT LOADING AND OFF-LOADING, PROCEED THROUGH P713 TO REACH P100 NAD TURN LEFT ON P100 LOADING AND OFF-LOADING, PROCEED TO REACH POINT C NDWEDWE MAGISTRATE COURT AND RETURN ON THE SAME ROUTE LOADING AND OFF-LOADING TO REACH POINT A IRELAND STREET TAXI RANK IN VERULAM.			
12.2	2206LS2206LS00053204 - VERULAM TO BUFFELSDRAAI: FROM IRELAND STREET TAXI RANK TURN RIGHT AT THE ROBOT TO TODE LOADING, TURN RIGHT TO WESTBROOK DRIVE, LOADING AND OFF-LOAD RIGHT TO REDCLIFFE DRIVE LOADING AND OFF-LOADING, TURN LEFT SF LOADING AND OFF-LOADING, PROCEED STRAIGHT TO REACH P93 AND RI A IRELAND STREET TAXI RANK IN VERULAM.	ING, PRO PORTS WA	CEED TO FIREWOOD ROAD LOADING AND OFF-LOADING, TURN NY, RIGHT OAK DRIVE, RIGHT REDCLIFFE DRIVE LEFT TO P521	
12.3	2206LS2206LS00053206 - NGONWENI/THUBALETHU TO VERULAM: FROM IRELAND STREET TAXI RANK IN VERULAM TURN RIGHT AT THE ROI LOADING AN OFF-LOADING PASS OSINDISWENI HOSPITAL, PROCEED PAS REACH P100 AND TURN RIGHT P100 LOADING AND OFF-LOADING, PROCE THUBELETHU ON THE SAME ROUTE LOADING AND OFF-LOADING TO IREL	SS THUMB ED WITH I	ELA PRIMARY SCHOOL WITH P98 TURN RIGHT D33 PROCEED TO P100 TO REACH THUBALETHU HIGH SCHOOL, TURN AROUND AT	

2206LS2206LS00053207 - VERULAM TO HAZELMERE DAM:
FROM IRELAND STREET TAXI RANK TURN LEFT AT THE ROBOT TO MOSS STREET, LOADING AND OFF-LOADING, TURN RIGHT TO SHALMAR ROAD/P79
PROCEED TO P100 LOADING AND OFF-LOADING TURN LEFT TO P530 AND PROCEED TO P239 LOADING AND OFF-LOADING UNTIL YOU REACH THE
DAMS GATE AND RETURN BACK ON THE SAME ROUTE LOADING AND OFF-LOADING TO REACH IRELAND STREET TAXI RANK.



LGKZNG33-2022-NOV

REGION: ALL

Application Number: APP0146538

Applicant: SW ZONDI 3) ID NO. 7112015378082 Association: NOT AVAILABLE

Existing Licence Holder: NOT APPLICABLE ID NO. NOT APPLICABLE 5)

Type of application: NEW OPERATING LICENCE 7)

Vehicle Type: OTHER 9)

Region: ETHEKWENI AND ILEMBE 11)

2) Gazette Number: LGKZNG33-2022-NOV

4) **Applicant Address:** 1581 SIMANGO ROAD HAMBANATHI T/SHIP TONGAAT 4339

Existing Licence Holder Address: NOT APPLICABLE 6)

Operating Licence Number: NOTAVAILABLE 8)

1 X 0 (SEATED) 10)

12.1 KZPRERC2892041 - SCHOLARS AND THEIR PERSONAL EFFECTS:

KZPRERC2892041 - SCHOLARS AND THEIR PERSONAL EFFECTS:
HOUSE NO. 1581 SIMANGO ROAD TO FAIRBREEZE SECONDARY SCHOOL
THE VEHICLE STARTS AT HOME HOUSE NO. 1581 SIMANGO ROAD WITH 3 LEARNERS TURN LEFT TO CHILI ROAD PROCEED STRAIGHT TURN IEFT TO
JIYANE ROAD PICK UP 4 LEARNERS AT HOUSE NO. 1561 PROCEED PICK UP 4 LEARNERS AT HOUSE NO. 1566 PROCEED STRAIGHT TURN LEFT TO
GUGULETHU AVENUE PICK UP 3 LEARNERS AT HOUSE NO. 1569 PROCEED STRAIGHT PICK UP 1 LEARNER AT HOUSE NO. 1570 U-TURN TO CHILI ROAD
PROCEED STRAIGHT TURN RIGHT TO HAMBANI ROAD PASS SENZOKUHLE DAY-CARE CENTRE PROCEED STRAIGHT TO MKHWANAZI ROAD PROCEED
PASS CHURCH OF THE HOLY GHOST TONGAAT TURN LEFT TO VANROVA ROAD PROCEED TURN RIGHT TO GOPALALL PROCEED TURN LEFT TO
VICTORIA PROCEED TO JOIN HIGH STREET AND REACH TONGAAT PRIMARY SCHOOL AND DROP OFF 5 LEARNERS PROCEED TURN LEFT TO
CHARLES SLATER AVENUE PROCEED STRAIGHT PASS SAINTS CHURCH MAIDSTONE PROCEED TURN RIGHT TO SCHOOL ROAD AND REACH
MAIDSTONE PRIMARY SCHOOL AND DROP OFF 4 LEARNERS PROCEED STRAIGHT PASS ELECTRICAL SUPPLIERS TURN RIGHT TO GREYLAND ROAD
AND REACH FAIRBREEZE SECONDARY SCHOOL AND DROP OFF 6 LEARNERS
I THEN RETURN HOME AND WAIT FOR SCHOOL DEPARTURE AND I USE THE SAME ROUTE TO DROP OFF ALL LEARNERS AT THEIR RESPECTIVE
HOMES.



LGKZNG33-2022-NOV

REGION: ALL

Applicant: □ IKHWEZI BUS SERVICE (PTY) LTD ID NO. 1957/001045/07
Association: NOT AVAILABLE 3)

Existing Licence Holder: NOT APPLICABLE **ID NO.** NOT APPLICABLE 5)

Type of application: NEW OPERATING LICENCE 7)

Vehicle Type: BUS 9)

Region: UMGUNGUNDLOVU 11)

Gazette Number: LGKZNG33-2022-NOV 2)

Applicant Address: 231 ROYSTON ROAD WILLOWTON 4) PIETERMARITZBURG 3201

Existing Licence Holder Address: NOT APPLICABLE 6)

Operating Licence Number: NOTAVAILABLE 8)

1 X 79 (SEATED) + 28 (STANDING) 10)

KZPRERC2891698 - CHARTER SERVICE AND THEIR PERSONAL EFFECTS: FROM 231 ROYSTON ROAD IN PIETERMARITZBURG TO PRE-ARRANGED PICK-UP POINTS WITHIN THE PROVINCE OF KWAZULU NATAL AND RETURN. 12.1



LGKZNG33-2022-NOV

REGION: ALL

1) Application Number: APP0146598

3) Applicant: A NAMULALLA ID NO. 7809175164083

ID NO. 7809175164083 Association: PHOENIX TAXI ASSOCIATION

5) Existing Licence Holder: AK KHAN ID NO. 6806285197087

7) Type of application: NORMAL TRANSFER

9) Vehicle Type: MINIBUS

11) Region: GREATER NORTH

2) Gazette Number: LGKZNG33-2022-NOV

4) Applicant Address: 152 STONEBRIDGE DRIVE STONEBRIDGE PHOENIX 4068

6) Existing Licence Holder Address:

SUNNINGDALE

8) Operating Licence Number: LGKZN1403002651

10) 1 X 15 (SEATED) + 0 (STANDING)

12.1 KZPRERC2759398 - PHOENIX INNER CIRCLE ROUTE UNIT 1 – UNIT 13
FROM PHOENIX TAXI RANK NO.86 INTO PANDORA ROAD, PICK UP PASSENGERS, LEFT TO LONGCROFT ROAD, PICK UP PASSENGERS, RIGHT TO PHOENIX HIGHWAY, PICK UP PASSENGERS, RIGHT TO LONG BURY, PICK UP PASSENGERS, CROSS PHOENIX HIGHWAY TO LENHAM DRIVE PICK UP PASSENGERS, LEFT TO FERNHAM DRIVE, PICK UP PASSENGERS INTO INDUSTRIAL PARK DRIVE PICK UP PASSENGERS LEFT TO HUNSLET DRIVE PICK UP PASSENGERS, RIGHT TO ABERDARE DRIVE PICK UP PASSENGERS RIGHT TO PHOENIX HIGHWAY, PICK UP PASSENGERS TO HILLHEAD DRIVE RIGHT TO WHITE HOUSE AND RETURN TO PHOENIX ON THE SAME ROUTE.

12.2 KZPRERCZ759447 - INNER CIRCLE UNIT 1, 2, 3, 4, 7 AND 8
FROM PHOEMIX TAXI RANK NO.86, LEFT TO LONGCROFT PICK UP PASSENGERS, RIGHT TO PHOENIX HIGHWAY PICK UP PASSENGERS, RIGHT TO RIDGECRORT DRIVE PICK UP PASSENGERS, RIGHT TO LONGBURRY DRIVE PICK UP PASSENGERS, LEFT TO CROFTBURY DRIVE PICK UP PASSENGERS, LEFT TO EASTBURY DRIVE PICK UP PASSENGERS, RIGHT TO WHITE HOUSE SHOPPING CENTRE. FROM WHITE HOUSE SHOPPING CENTRE INTO RIO3 LEFT INTO PHOENIX HIGHWAY, LEFT TO GREENBURY DRIVE, LEFT TO DALEVIEW DRIVE, LEFT TO STONEBRIDGE DRIVE, LEFT TO RISEGATE DRIVE, LEFT TO STONEBRIDGE DRIVE AGAIN, RIGHT TO GREENBURY DRIVE, LEFT TO TOWER ROAD, LEFT TO CARDINAL ROAD, RIGHT TO STONEBRIDGE DRIVE, LEFT TO STONEBRIDGE DRIVE, LEFT TO PHOENIX HIGHWAY, RIGHT TO PANDORA INTO PHOENIX

12.3 KZPRERC2759496 - INNER CIRCLE UNIT 1, 2, 3, 4, 5, 6, 7, 8, 9, 10, 11, 12 AND 13
FROM PHOENIX TAXI RANK NO. 86 TO PANDORA ROAD, RIGHT TO LONGCROFT PICK UP PASSENGERS, RIGHT TO LONGBURY DRIVE PICK UP PASSENGERS, INTO LENHAM DRIVE PICK UP PASSENGERS, LEFT TO WHETSTONE DRIVE, PICK UP PASSENGERS, LEFT TO BROOKSTONE DRIVE PICK UP PASSENGERS AND RETURN AT THE CLINIC, PICK UP PASSENGERS, LEFT TO FERNHAM DRIVE PICK UP PASSENGERS, LEFT TO PHOENIX INDUTRIAL PARK PICK UP PASSENGERS RIGHT TO PHOENIX HIGHWAY PICK UP PASSENGERS LEFT TO CLAYFIELD DRIVE PICK UP PASSENGERS, LEFT TO CRANBROOK DRIVE PICK UP PASSENGERS, RIGHT TO ROCKFORD DRIVE, LEFT TO REDBURY DRIVE, LEFT TO RUSTON PLACE PICK UP PASSENGERS, LEFT TO PHOENIX HIGHWAY PICK UP PASSENGERS, RIGHT TO R103 INTO WHITE HOUSE AND RETURN ON THE SAME ROUTE.

PASSENGERS, LEFT TO PHOENIX HIGHWAY PICK UP PASSENGERS, RIGHT TO R103 INTO WHITE HOUSE AND RETURN ON THE SAME ROUTE.

12.4

KZPRERC2759545 - INNER CIRCLE UNTI 13, 14, 15 AND 16

FROM PHOENIX PLAZA TAXI RANK NO.86, RIGHT TO PANDORA STREET PICK UP PASSENGERS, RIGHT TO PHATHEON STREET PICK UP PASSENGERS, RIGHT TO J G CHAMPION DRIVE PICK UP PASSENGERS, RIGHT TO BRAISFORD AVENUE PICK UP PASSENGERS INTO TATFORD AVENUE PICK UP PASSENGERS, LEFT TO RUEFORD AVENUE PICK UP PASSENGERS, RIGHT TO LENHAM DRIVE PICK UP PASSENGERS, LEFT TO NORTHCROFT AVENUE PICK UP PASSENGERS, RIGHT TO NORTHCROFT AVENUE PICK UP PASSENGERS, RIGHT TO REDLEN ROAD PICK UP PASSENGERS, RIGHT TO ESLEEN CRESCENT PICK UP PASSENGERS, LEFT TO NORTHCROFT DRIVE PICK UP PASSENGERS, LEFT TO ESLEEN CRESCENT PICK UP PASSENGERS RIGHT TO RUFFLEEN ROAD PICK UP PASSENGERS, LEFT TO IVERHAM DRIVE PICK UP PASSENGERS, LEFT TO WESTHAM DRIVE, PICK UP PASSENGERS RIGHT TO WESTHAM ROAD, PICK UP PASSENGERS, LEFT TO IVERHAM ROAD, PICK UP PASSENGERS AND TURN BACK AT KWAMAMBA STORES ON WESTHAM ROAD, PICK UP PASSENGERS RIGHT TO WESTHAM ROAD, PICK UP PASSENGERS RIGHT TO BROOKSFERN ROAD, PICK UP PASSENGERS RIGHT TO TOTTENHAM PLACE, PICK UP PASSENGERS LEFT TO HEXHAM, LEFT TO TWICKENHAM PLACE PICK UP PASSENGERS LEFT TO HEXAM, LEFT TO TO WESTHAM ROAD PICK UP PASSENGERS RIGHT TO JG CHAMPION DRIVE PICK UP PASSENGERS RIGHT TO JG CHAMPION DRIVE PICK UP PASSENGERS RIGHT TO JG CHAMPION DRIVE PICK UP PASSENGERS RIGHT TO DECK UP PASSENGERS RIGHT TO PHOENIX HIGHWAY RIGHT TO PHATHEON INTO PHOENIX PLAZA TAXI RANK NO.86.

INDERCENTANCE OF THE SAME ROAD PICK UP PASSENGERS LEFT TO HEXHAM NO.86.

***INDERCENTANCE OF THE SAME ROAD PICK UP PASSENGERS RIGHT TO PHOENIX PLAZA TAXI RANK NO.86.**

***INDERCENTANCE OF THE SAME ROAD PICK UP PASSENGERS RIGHT TO PHOENIX PLAZA TAXI RANK NO.86.**

***INDERCENTANCE OF THE SAME ROAD PICK UP PASSENGERS RIGHT TO PHOENIX PLAZA TAXI RANK NO.86.**

12.5 KZPRERC2759594 - PALM VIEW ROUTE INNER CIRCLE UNIT 20, 21, 23 AND 25
FROM PHOENIX PLAZA TAXI RANK NO.86 LEFT TO PERGUSUS ROAD PICK UP PASSENGERS, RIGHT TO PHOENIX HIGHWAY PICK UP PASSENGERS,
LEFT TO HANNAFORD DRIVE PICK UP PASSENGERS, RIGHT TO CANEHAVEN DRIVE PICK UP PASSENGERS, RIGHT TO JG CHAMPION DRIVE PICK UP
PASSENGERS, LEFT TO PALMVIEW DRIVE PICK UP PASSENGERS, RIGHT TO TRENANCE PARK DRIVE PICK UP PASSENGERS, LEFT TO CENTRAL PARK
DRIVE PICK UP PASSENGERS LEFT TO PALMVIEW DRIVE PICK UP PASSENGERS RIGHT TO JG CHAMPION DRIVE PICK UP PASSENGERS, LEFT TO
CANEHAVEN DRIVE PICK UP PASSENGERS, LEFT TO HANNAFORD DRIVE PICK UP PASSENGERS RIGHT TO PHOENIX HIGHWAY PICK UP
PASSENGERS, LEFT TO LONGCROFT, RIGHT TO PANDORA ROAD TO PHOENIX TAXI RANK NO.86 IN PHOENIX PLAZA.

12.6 KZPRERC2759643 - TERRANCE MANOR ROUTE UNTI 15, 19, 20, 23 AND 24
FROM PHOENIX PLAZA RANK NO.86 PICK UP PASSENGERS, RIGHT TO PANDORA ROAD PICK UP PASSENGERS RIGHT TO PHARTHENON STREET PICK UP PASSENGERS RIGHT TO CHARTFORD DRIVE PICK UP PASSENGERS, LEFT TO SUNFORD DRIVE PICK UP PASSENGERS, RIGHT TO CHARTFORD DRIVE PICK UP PASSENGERS, LEFT TO SUNFORD DRIVE PICK UP PASSENGERS, RIGHT TO ALLENFORD DRIVE PICK UP PASSENGERS, LEFT TO DESCRIPTION OF PASSENGERS, LEFT TO CHARTFORD DRIVE PICK UP PASSENGERS, LITT TO CARDHAM DRIVE PICK UP PASSENGERS, INTO BROOKDALE DRIVE PICK UP PASSENGERS LEFT TO TENANCE PARK DRIVE PICK UP PASSENGERS, RIGHT TO CHESTBROOK DRIVE PICK UP PASSENGERS, RIGHT TOPALMVIEW DRIVE PICK UP PASSENGERS, RIGHT TOPALMVIEW DRIVE PICK UP PASSENGERS, RIGHT TO CARDHAM DRIVE PICK UP PASSENGERS, RIGHT TO PASSENGERS, LEFT TO LONGCROFT, RIGHT TO PASSENGERS, LEFT TO PHOENIX TAXI RANK NO.86 IN PHOENIX PLAZA.

12.7 KZPRERC2759692 - UNIT 17, 18, 19, 20, 21 AND 22
FROM PHOENIX TAXI RANK NO.86 IN PHOENIX PLAZA, PICK UP PASSENGERS, LEFT TO PARTHENON PICK UP PASSENGERS, RIGHT TO PHOENIX HIGHWAY PICK UP PASSENGERS, LEFT TO SIVE PICK UP PASSENGERS, LEFT TO RUDMORE DRIVE PICK UP PASSENGERS, LEFT TO ORDIVE PICK UP PASSENGERS, RIGHT TO VIEWHAVEN DRIVE PICK UP PASSENGERS, LEFT TO JG CHAMPION PICK UP PASSENGERS, LEFT TO CANEHAVEN DRIVE PICK UP PASSENGERS, LEFT TO FOREST HAVEN DRIVE PICK UP PASSENGERS, LEFT TO CANEHAVEN DRIVE PICK UP PASSENGERS, LEFT TO CANEHAVEN DRIVE PICK UP PASSENGERS, RIGHT TO HANNAFORD DRIVE PICK UP PASSENGERS, RIGHT TO PHOENIX HIGHWAY, PICK UP PASSENGERS, LEFT TO LONGCROFT, RIGHT TO PANDORA ROAD TO PHOENIX TAXI RANK IN PHOENIX PLAZA.



LGKZNG33-2022-NOV

REGION: ALL

12.8

KZPRERC2759741 - PHOENIX TO VERULAM FROM PHOENIX PLAZA TAXI RANK NO.86 TOPHOENIX HIGHWAY PCIK UP PASSENGER, TO RANK NO.103 PICK UP PASSENGERS, RIGHT TO WHITEHOUSE PICK UP POINT, PICK UP PASSENGERS CONTINUE TO MT EDGECOMBE PICK UP POINT PICK UP PASSENGERS CONTINUE ON R103, LEFT TO M27 (JABU NGCOBO DRIVE) INTO IRELAND STREET VERULAM AND RETURN ON THE SAME ROUTE.

PHOENIX TO VERULAM (ALTERNATIVE ROUTE)

FROM PHOENIX TAXI RANK NO.86 PICK UP PASSENGERS LEFT TO PEGASUS STREET PICK UP PASSENGERS LEFT TO PHOENIX HIGHWAY PCIK UP PASSENGERS RIGHT TO INDUSTRIAL PARK PICK UP PASSENGERS, RIGHT TO FERNHAM DRIVE PICK UP PASSENGERS, LEFT TO LENHAM DRIVE PICK UP PASSENGERS, LEFT TO JG CHAMPION DRIVE PICK UP PASSENGERS, LEFT TO R102 (GOPALAL HURBANS) RIGHT TO M27, LEFT RO IRELNAD STREET TAXI RANK IN VERULAM.

RETURN ROUTE

FROM IRELAND STREET TAXI RANK IN VERULAM. INTO M27 (JABU NGCOBO) RIGHT TO OLD MAIN ROAD, RIGHT TO PHOENIX PLAZA TAXI RANK IN PHOENIX PLAZA.

12.9 KZPREBC2759790 - PHOENIX TO MT EDGECOMBE

PARTHERCE/39/04-FINDENIX TO WIT EDGECOMBE
FROM PHOENIX TAXI RANK NO.86 IN PHOENIX PLAZA PICK UP PASSENGERS LEFT TO PANDORA STREET PICK UP PASSENGERS LEFT TO
PARTHENON PICK UP PASSENGERS RIGHT TO PHOENIX HIGHWAY PICK UP PASSENGERS RIGHT TO R102, LEFT TO SIPHOSETHU ROAD, LEFT TO
FLANDERS DRIVE TO FLANDERS MALL IN MT. EDGECOMBE AND RETURN TO PHOENIX PLAZA TAXI RANK NO.86 IN PHOENIX PLAZA ON THE SAME

KZPRERC2759839 - PHOENIX TO DURBAN 12.10

FROM PHOENIX TAXI RANK NO.86 IN PHOENIX PLAZA PICK UP PASSENGERS, LEFT TO PANDORA STREET PICK UP PASSENGERS, LEFT TO PARTHENON PICK UP PASSENGERS, RIGHT TOPHOENIX HIGHWAY PICK UP PASSENGERS, RIGHT TO R102, LEFT TO SIPHOSETHU ROAD, LEFT TO FLANDERS DRIVE, INTO M41, RIGHT INTO BRAMFISHER ROAD, LEFT TO SOLDIERS WAY LEFT TO DENNIS HURLEY STREET, LEFT TO INGCUCE STREET, LEFT TO A B XUMA STREET INTO RANK NO.79 IN DURBAN. RANK 39 IN DURBAN

FROM BRAMFISHER ROAD LEFT TO GREY STREET LEFT TO PRINCE EDWARD STREET TO RANK NO.39 IN DURBAN AND RETURN TO PHOENIX. RANK 57 IN DURBAN

ROM JULIUS NYERERE AVENUE RIGHT TO MARKET ROAD RIGHT TO JOHANNES NKOSI STREET TO RANK 57 IN DURBAN AND RETURN TO PHOENIX.

FROM BRAMFISHER ROAD INTO DAVID WEBSTER STREET RIGHT TO JULIUS NYERERE AVENUE, RIGHT TO MARKET ROAD TAXI RANKNO.250 AND RETURN TO PHOENIX.



LGKZNG33-2022-NOV

REGION: ALL

	Province of	KwaZulu-Natal		REGION. ALL
1)	Application Number: APP014662	23	2)	Gazette Number: LGKZNG33-2022-NOV
3)	Applicant: M GUMEDE ID NO. 7912215713081 Association: BHEKITHEMBA TAX	KI ASSOCIATION	4)	Applicant Address: J1753 SIHAYO ROAD UMLAZI 4066
5)	Existing Licence Holder: NN MK ID NO. 7005105603080	HUNGO	6)	Existing Licence Holder Address: U 376 UMLAZI UMLAZI, DURBAN KWA ZULU NATAL KWA-ZULU NATAL 4031
7)	Type of application: NORMAL TR	RANSFER	8)	Operating Licence Number: LGKZN1203001288
9)	Vehicle Type: MINIBUS		10)	1 X 15 (SEATED) + 0 (STANDING)
11)	Region: NINGIZMU 2			
12.1	2206PX2209WC00049169 - SECTION CC TO ISIPINGO / PROSPECTON FROM CC SECTION TAXI RANK INTO SOUTH SPINAL ROAD, LEFT INTO 2104, LEFT INTO 2103 AND PROCEED TO M.R. 60 AND TURN LEFT INTO AND ALONG UMBUMBULU ROAD (M 35) AND PROCEED TO ISIPINGO OR PROSPECTON AS PER ROUTES 6.1 OR 6.2 AND RETURN ALONG THE SAME ROUTE IN REVERSE.			
12.2	2206PY238V1A00049170 - UMLAZI SECTIONAA TO ISIPINGO / PROSPECTON FROM AA SECTION TAXI RANK INTO DINIZULU GROOVE, RIGHT INTO BHUBESI LANE, RIGHT INTO DINGANE AVENUE, RIGHT INTO NGWENYA GROOVE, LEFT INTO BOYI SIMELANE AVENUE, LEFT INTO MPONGELE LANE AND PROCEED TO SIMELANE DRIVE. ENTER SOUTH SPINAL ROAD, LEFT INTO 2104, LEFT INTO 2103 TO MR 60 AND LEFT INTO UMBUMBULU ROAD (M 35) AND PROCEED AS PER ROUTE NO 1.			
12.3	2206QF2209WC00049171 - UMLAZI SECTIONAA TO ISIPINGO FROM M 35, LEFT INTO OLD MAIN ROAD, LEFT INTO ALEXANDRA AVENUE, RIGHT INTO THOMAS AVENUE AND PROCEED TO ISIPINGO TAXI RANK C AND RETURN ALONG THE SAME ROUTE IN REVERSE.			
12.4	2206QB2209WC00049173 - UMLAZI SECTIONZ TO PROSPECTON TO PROSPECTON PROCEED FROM M 35, LEFT INTO OLD MAIN ROAD, RIGHT INTO JEFFELS ROAD, INTO JOINER ROAD AND PROCEED INTO PROSPECTON ROAD RIGHT INTO AVENUE EAST, RETURN AND TURN RIGHT INTO PROSPECTON ROAD AND PROCEED, LEFT INTO WILCOX ROAD, INTO JEFFELS ROAD AND PROCEED INTO OLD MAIN ROAD AND PROCEED TO UMLAZI AS PER THE FORWARD ROUTE IN REVERSE.			
12.5	238V1A238TB900049176 - M35 TO PROSPECTON ROAD FROM M35, LEFT INTO OLD MAIN ROAD, RIGHT INTO JEFFELS ROAD, INTO JOINER ROAD AND PROCEED INTO PROSPECTON ROAD, RIGHT INTO AVENUE EAST, RETURN AND TURN RIGHT INTO PROSPECTON ROAD AND PROCEED, INTO OLD MAIN ROAD AND PROCEED TO UMLAZI AS PER THE FORWARD ROUTE IN REVERSE.			
12.6	2202IR2202IR00049177 - CONDITIO	NS - BHEKITHEMBA TAXI ASSOCIA	TION	
	1.PASSENGERS MAY BE PICKED U	JP AND / OR SET DOWN ONLY AT D	ESIGNATED TAX	KI RANKS OR TAXI STOPS, WHICH WILL EXCLUDE BUS STOPS.
	2. ENTRY OR RANKING ON PRIVATE PROPERTY IS NOT PERMITTED WITHOUT THE WRITTEN PERMISSION OF THE LANDLORD, A COPY OF WHICH MUST BE SUPPLIED TO THE BOARD			
		AND SETTING DOWN DOWN OF PAS		A COMMON ROUTE, AS CONTEMPLATED IN SECTION 88(2)(B) OF SUCH ROUTE IS NOT PERMITTED, A COPY OF SUCH AN
	THE RANK, EXCESS VEHICLES MU. 5. RANK PERMITS OR LETTERS OF RESPECT OF ALL RANKS IN MUN MAJOR TOWN AND CITIES. 6. THE ALLOCATION OF ANY ROUT TO THE CONDITION THAT IT HAS GOOD FAITH AND THAT SUCH R. TRANSPIRE THAT THE ROUTE P. CONFLICT DUE TO IT HAVING BE FALSE INFORMATION SUPPLIED ERROR. IN SUCH INSTANCE THE RETURNED TO THE BOARD FOR	IST HOLD ELSEWHERE AT DESIGNA F AUTHORITY MUST BE PRODUCED INICIPALITY ARREARS, IN PARTICULA ITE OR PORTION OF A ROUTE IS SUIT IS BEEN APPROVED AND ALLOCATE OUTE WILL BE INVALID SHOULD IT ORTION THEREOF WILL, OR HAS C. EEN APPROVED BASED ON INCORE TO THE BOARD OR AS RESULT OF ITO THE BOARD OR AS RESULT OR OR AS RES	ATED HOLDING D IN AR BJECT D IN AUSED RECT OR F AN	E ACCOMMODATED IN THE DEMARCATED AREA MAY OCCUPY AREAS



LGKZNG33-2022-NOV

REGION: ALL

Application Number: APP0146629

3) Applicant: CJ PHIRI

ID NO. 7906260314084
Association: THUTHUKANI TAXI OWNERS ASSOCIATION

Existing Licence Holder: SE PHIRI 5)

ID NO. 7609275419084

2) Gazette Number: LGKZNG33-2022-NOV

4) Applicant Address: C 1155 TOTTENHAM RD PARKGATE **VERULAM**

Existing Licence Holder Address: 6)

PO BOX 2158 VERULAM **DURBAN** KWAZULU-NATAL

4340

Type of application: DECEASED TRANSFER Operating Licence Number: LGKZN1403002255 7) 8)

Vehicle Type: MINIBUS 9) 10)

Region: GREATER NORTH 11)

1 X 15 (SEATED) + 0 (STANDING)

12.1 2206LS2206LS00053203 - VERULAM TO NDWEDWE COURT 2206LS2206LS00053203 - VEHULAM TO NDWEDWE COURT:
FROM POINT A IRELAND STREET TAXI RANK IN VERULAM TURNING RIGHT AT THE ROBOT TO TODD STREET, LOADING AND OFF-LOADING, PROCEED
TO P98 LOADING AND OFF-LOADING TURN RIGHT TO P713 LOADING AND OFF-LOADING TURNING RIGHT TO D1515 LOADING AND OFF-LOADING,
PROCEED TO NTAPHUKA PRIMARY SCHOOL POINT B, FROM NTAPHUKA PRIMARY, TURN RIGHT TO D1651, TURN RIGHT TO D1649 LOADING AND OFFLOADING TO REACH NDODEMBI PRIMARY SCHOOL AND RETURN TO POINT B NTAPHUKA PRIMARY SCHOOL LOADING AND OFF-LOADING, FROM
POINT B NTAPHUKA, TURN LEFT TO D1515 LOADING AND OFF-LOADING, PROCEED TO REACH P713, TURN RIGHT LOADING AND OFF-LOADING,
PROCEED THROUGH P713 TO REACH P100 NAD TURN LEFT ON P100 LOADING AND OFF-LOADING, PROCEED TO REACH POINT C NOWEDWE

MAGISTRATE COURT AND RETURN ON THE SAME ROUTE LOADING AND OFF-LOADING TO REACH POINT A IRELAND STREET TAXI RANK IN VERULAM.

12.2 2206LS2206LS00053204 - VERULAM TO BUFFELSDRAAI:

2206LS2206LS00053204 - VENULAM TO BUFFELSDHAAI:
FROM IRELAND STREET TAXI RANK TURN RIGHT AT THE ROBOT TO TODD STREET, LOADING AND OFF-LOADING, TURN LEFT TO OAKLANDS DRIVE
LOADING, TURN RIGHT TO WESTBROOK DRIVE, LOADING AND OFF-LOADING, PROCEED TO FIREWOOD ROAD LOADING AND OFF-LOADING, TURN
RIGHT TO REDCLIFFE DRIVE LOADING AND OFF-LOADING, TURN LEFT SPORTS WAY, RIGHT OAK DRIVE, RIGHT REDCLIFFE DRIVE LEFT TO P521
LOADING AND OFF-LOADING, PROCEED STRAIGHT TO REACH P93 AND RETURN ON THE SAME ROUTE LOADING AND OFF-LOADING TO REACH POINT A IRELAND STREET TAXI RANK IN VERULAM.

12.3

2206LS2206LS00053206 - NGONWENI/THUBALETHU TO VERULAM:
FROM IRELAND STREET TAXI RANK IN VERULAM TURN RIGHT AT THE ROBOT TO TODD STREET, LOADING AND OFF-LOADING, PROCEED TO P98
LOADING AN OFF-LOADING PASS OSINDISWENI HOSPITAL, PROCEED PASS THUMBELA PRIMARY SCHOOL WITH P98 TURN RIGHT D33 PROCEED TO
REACH P100 AND TURN RIGHT P100 LOADING AND OFF-LOADING, PROCEED WITH P100 TO REACH THUBALETHU HIGH SCHOOL, TURN AROUND AT
THUBELETHU ON THE SAME ROUTE LOADING AND OFF-LOADING TO IRELAND STREET TAXI RANK IN VERULAM.

12.4

2206LS2206LS00053207 - VERULAM TO HAZELMERE DAM:
FROM IRELAND STREET TAXI RANK TURN LEFT AT THE ROBOT TO MOSS STREET, LOADING AND OFF-LOADING, TURN RIGHT TO SHALMAR ROAD/P79
PROCEED TO P100 LOADING AND OFF-LOADING TURN LEFT TO P530 AND PROCEED TO P239 LOADING AND OFF-LOADING UNTIL YOU REACH THE
DAMS GATE AND RETURN BACK ON THE SAME ROUTE LOADING AND OFF-LOADING TO REACH IRELAND STREET TAXI RANK.



LGKZNG33-2022-NOV

REGION: ALL

 Applicat 	ion Number:	APP0146636
------------------------------	-------------	------------

Applicant: □ IKHWEZI BUS SERVICE (PTY) LTD ID NO. 1957/001045/07
Association: NOT AVAILABLE 3)

Existing Licence Holder: NOT APPLICABLE **ID NO.** NOT APPLICABLE 5)

Type of application: NEW OPERATING LICENCE 7)

Vehicle Type: BUS 9)

12.1

Region: UMGUNGUNDLOVU 11)

Gazette Number: LGKZNG33-2022-NOV 2)

Applicant Address: 231 ROYSTON ROAD WILLOWTON 4) PIETERMARITZBURG 3201

Existing Licence Holder Address: NOT APPLICABLE 6)

Operating Licence Number: NOTAVAILABLE 8)

1 X 65 (SEATED) + 15 (STANDING) 10)

KZPRERC2891698 - CHARTER SERVICE AND THEIR PERSONAL EFFECTS: FROM 231 ROYSTON ROAD IN PIETERMARITZBURG TO PRE-ARRANGED PICK-UP POINTS WITHIN THE PROVINCE OF KWAZULU NATAL AND RETURN.



LGKZNG33-2022-NOV

REGION: ALL

Applicant: □ IKHWEZI BUS SERVICE (PTY) LTD ID NO. 1957/001045/07
Association: NOT AVAILABLE 3)

Existing Licence Holder: NOT APPLICABLE **ID NO.** NOT APPLICABLE 5)

Type of application: NEW OPERATING LICENCE 7)

Vehicle Type: BUS 9)

12.1

Region: UMGUNGUNDLOVU 11)

Gazette Number: LGKZNG33-2022-NOV 2)

Applicant Address: 231 ROYSTON ROAD WILLOWTON 4) PIETERMARITZBURG 3201

Existing Licence Holder Address: NOT APPLICABLE 6)

Operating Licence Number: NOTAVAILABLE 8)

1 X 65 (SEATED) + 15 (STANDING) 10)

KZPRERC2891698 - CHARTER SERVICE AND THEIR PERSONAL EFFECTS: FROM 231 ROYSTON ROAD IN PIETERMARITZBURG TO PRE-ARRANGED PICK-UP POINTS WITHIN THE PROVINCE OF KWAZULU NATAL AND RETURN.



LGKZNG33-2022-NOV

REGION: ALL

Applicant: □ IKHWEZI BUS SERVICE (PTY) LTD ID NO. 1957/001045/07
Association: NOT AVAILABLE 3)

Existing Licence Holder: NOT APPLICABLE **ID NO.** NOT APPLICABLE 5)

Type of application: NEW OPERATING LICENCE 7)

Vehicle Type: BUS 9)

12.1

Region: UMGUNGUNDLOVU 11)

Gazette Number: LGKZNG33-2022-NOV 2)

Applicant Address: 231 ROYSTON ROAD WILLOWTON 4) PIETERMARITZBURG 3201

Existing Licence Holder Address: NOT APPLICABLE 6)

Operating Licence Number: NOTAVAILABLE 8)

1 X 66 (SEATED) + 15 (STANDING) 10)

KZPRERC2891698 - CHARTER SERVICE AND THEIR PERSONAL EFFECTS: FROM 231 ROYSTON ROAD IN PIETERMARITZBURG TO PRE-ARRANGED PICK-UP POINTS WITHIN THE PROVINCE OF KWAZULU NATAL AND RETURN.



LGKZNG33-2022-NOV

REGION: ALL

Application Number: APP0146662 1)

3) Applicant: TMM MVUBELO ID NO. 6703015646089

Association: NTUZUMA TAXI ASSOCIATION

Existing Licence Holder: NOT APPLICABLE **ID NO.** NOT APPLICABLE 5)

Type of application: NEW OPERATING LICENCE 7)

Vehicle Type: MINIBUS TAXI 9)

Region: GREATER NORTH 11)

Gazette Number: LGKZNG33-2022-NOV 2)

Applicant Address: 4) E1150 NTUZUMA TOWNSHIP

KWAMASHU 4359

Existing Licence Holder Address: 6)

NOT APPLICABLE

Operating Licence Number: LKNKZN016758 8)

1 X 9-16 (SEATED) + 0 (STANDING) 10)

12.1 2206MY21004R00049295 - NTUZUMA TO DURBAN

FROM ITHENDELE DRIVE TAXI RANK NEAR KWANOZAZA SHOPPING CENTRE ALONG ANY OF ROUTES (S) 1 TO 4 ABOVE INTO NTUZUMA ACESS ROAD RIGHT INTO KWAMASHU HIGHWAY (M25) INTO NORTH COAST ROAD INTO UMGENI ROAD (PROCEED TO SOLDIER'S WAY AND TO SOLDIER'S WAY TAX RANK OR RIGHT INTO LEOPOLD STREET RIGHT INTO WARWICK AVENUE INTO CENTENARY ROAD AND PROCEED TO CENTENARY ROAD TAXI RANK.

FROM ITHENDELE DRIVE TAXI RANK NEAR KWANOZAZA SHOPPING CENTRE ALONG ANY OF THE INNER CIRCLE ROUTES WITHIN NTUZUMA AS PER ROUTES 1 TO 4 ABOVE INTO KWAMASHU HIGHWAY(M25) RIGHT INTO THE N2 LEFT INTO INANDA ROAD (M21) INTO SEA COW LAKE ROAD RIGHT INTO NORTH COAST ROAD AND PROCEED TO THE END POINTS AS IN 1.1 ABOVE.

FROM THE STATING POINT IN 1.1 ABOVE INTO KWAMASHU HIGHWAY (M25 RIGHT INTO THE N2 LEFT INTO INANDA ROAD (M21) OFF RAMP LEFT INTO UMGENI ROAD (M19) ALONG UMGENI ROAD AND PROCEED TO THE END POINTS AS IN 1.1

FROM THE STARTING POINT IN 1.1 ABOVE INTO KWAMASHU HIGHWAY RIGHT INTO THE N2 ALONG THE N2 LEFT INTO THE N3 ALONG THE N3 INTO OLD DUTCH ROAD (LEFT INTO CENTENARY ROAD AND PROCEED TO CENTENARY ROAD TAXI RANK OR INTO ALICE STREET RIGHT INTO SOLDIER'S WAY AND PROCEED TO SOLDIER'S WAY TAXI RANK.

FROM THE STARTING POINT IN 1.1 ABOVE INTO KWAMASHU HIGHWAY (M25) INTO NORTH COAST ROAD INTO UMGENI ROAD LEFT INTO ARGYLE ROAD RIGHT INTO BRICKHILL ROAD INTO POINT ROAD RIGHT INTO BAY TERRACE RIGHT INTO STANGER STREET LEFT INTO ORDNANCE ROAD LEFT INTO SOLDIER'S WAY RIGHT INTO QUEEN STREET RIGHT INTO FIELD STREET AND PROCEED TO SOLDIER'S WAY TAXI RANK OR INTO LEOPOLD STREET RIGHT INTO WARWICK AVENUE INTO CENTENARY ROAD AND PROCEED TO CENTENARY ROAD TAXI RANK.

12.2 2206MY2206RK00049296 - NTUZUMA TO PINETOWN

> FROM THE STARTING POINT ON ITHENDELE DRIVE NEAR KWANOZAZA SHOPPING CENTRE ALONG ANY OF THE INNER CIRCLE ROUTES 1 TO 4 WITHIN NTUZUMA TOWNSHIP ALONG ITHENDELE DRIVE LEFT INTO NTUZUMA ACCEDD ROAD RIGHT INTO KWAMASHU HIGHWAY (M25) TURN RIGHT INTO THE N2 ALONG THE N2 LEFT INTO INANDA ROAD (M21) OFF RAMP RIGHT INTO UMGENI ROAD (M19) INTO ST JOHNS AVENUE RIGHT INTO OLD MAIN ROAD LEFT INTO MOODIE STREET RIGHT INTO HILL STREET AND PROCEED TO THE END POINT ON HILL STREET

> FROM THE STARTING POINT ABOVE ALONG THE ROUTES INDICATED ABOVE RIGHT INTO THE N2 ALONG THE N2 INTO THE N3 INTO THE M13 RIGHT INTO OLD MAIN ROAD RIGHT INTO MOODIE STREET RIGHT INTO HILL STREET AND PROCEED TO THE END POINT ON HILL STREET

AND
FROM THE STARTING POINT ABOVE ALONG THE ROUTES INDICATED ABOVE RIGHT INTO UMGENI ROAD (M19) ALONG THE M19 RIGHT INTO OTTO
VOLEK ROAD LEFT INTO SHEPSTONE ROAD LEFT INTO REGENT STREET RIGHT INTO CHELSEA AVENUE LEFT INTO CHELSEA AVENUE LEFT INTO
ESCOM ROAD RIGHT INTO OLD MAIN ROAD RIGHT INTO TRAFFORD ROAD LEFT INTO HILLCLIMB ROAD LEFT INTO KYALAMI ROAD INTO CIRCUIT ROAD
LEFT INTO MALCOLM ROAD LEFT INTO ALBERT ROAD LEFT INTO ALEXANDER ROAD LEFT INTO OLD MAIN ROAD RIGHT INTO MOODIE STREET RIGHT
INTO HILL STREET AND PROCEED TO THE TAXI RANK ON HILL STREET.

12.3 2206MY2206U200049297 - NTUZUMA TO VERULAM

> FROM THE STARTING POINT (ITHENDELE DRIVE TAXI RANK) NEAR KWANOZAZA SHOPPING CENTRE ALONG ANY OF THE INNER CIRCLE ROUTES WITHIN NTUZUMA TOWNSHIP ALONG ITHENDELE DRIVE LEFT INTO NTUZUMA ACCESS ROAD RIGHT INTO KWAMASHU HIGHWAY (M25) ALONG THE M25 LEFT INTO R102 PASS WHITE HOUSE SHOPPING CENTRE ALONG R102 RIGHT INTO WICK STREET LEFT INTO IRELAND STREET AND PROCEED TO AN APPROVED TAXI RANK ON IRELAND STREET

ALTERNATIVE BOUTE

ALLONG THE SAME ROUTE ABOVE INTO NTUZUMA ACCESS ROAD INTO INDUSTRIAL PARK ROAD LEFT INTO PHOENIX HIGHWAY LEFT INTO R102 AND PROCEED TO VERULAM AS PER THE ABOVE ROUTE.

2206MY2206SA00049298 - NTUZUMA TO PHOENIX (UMHLANGA) 12.4

RESTRICTION: NO PICKING UP OF PASSENGERS ON PHOENIX HIGHWAY.

FROM THE STARTING POINT (ITHENDELE DRIVE TAXI RANK)NEAR KWANOZAZA SHOPPING CENTRE ALONG ANY OF THE INNER CIRCLE ROUTES 1 T 4 WITHIN NTUZUMA TOWNSHIP ALONG ITHENDELE DRIVE LEFT INTO NTUZUMA ACCESS ROAD INTO INDUSTRIAL PARK ROAD LEFT INTO PHOENIX HIGHWAY RIGHT INTO INTO M41 LEFT INTO UMHLANGA ROCKS DRIVE INTO LIGHTHOUSE ROAD LEFT INTO TANAGER WAY RIGHT INTO LAGOON DRIVE RIGHT INTO LIGHT HOUSE ROAD LEFT INTO AN ON RAMP TO THE M4 RIGHT INTO ARGYLE ROAD LEFT INTO UMGENI ROAD LEFT INTO UMGE ROAD AND PROCEED TO THE RANK (S) AS PER ANY OF THE ROUTES (1.1 TO 1.5) ALTERNATIVE ROUTE ALONG THE M25 LEFT INTO THE N2 RIGHT INTO THE M41 AND PROCEED AS PER THE ABOVE ROUTE.

12.5 21004R2206MY00049299 - DURBAN TO NTUZUMA

FROM SOLDIER'S WAY TAXI RANK RIGHT INTO FIELD STREET INTO ALBERT STREET INTO UMGENI ROAD INTO NORTH COAST ROAD INTO KWAMASHU HIGHWAY (M25) LEFT INTO NTUZUMA ACCESS ROAD ALONG NTUZUMA ACCESS ROAD RIGHT INTO ITHENDELE DRIVE AND PROCEED TO NTUZUMA ALONG ANY OF THE INNER CIRLE ROUTES WITHIN NTUZUMA.

FROM CENTENARY ROAD TAXI RANK RIGHT INTO MARKET ROAD LEFT INTO ALICE STREET LEFT INTO ALBERT STREET INTO UMGENI ROAD INTO NORTH COAST ROAD INTO KWAMASHU HIGHWAY (M25) AND PROCEED TO THE END POINT ALONG ROUTES IN 5.1 ABOVE.

FROM SOLDIER'S WAY TAXI RANK RIGHT INTO FIELD STREET LEFT INTO LEOPOLD STREET INTO CANONGATE ROAD OR FROM CENTENARY ROAD TAXI RANK RIGHT INTO MARKET ROAD RIGHT INTO LEOPOLD STREET INTO CANONGATE ROAD INTO THE WESTERN FREEWAY (N3) INTO THE N2 LEFT INTO KWAMASHU HIGHWAY (M25) AND PROCEED TO THE END POINT ALONG ROUTES IN 5.1 ABOVE.



LGKZNG33-2022-NOV

REGION: ALL

12.6 2206S92206MY00049300 - KWAMASHU TO NTUZUMA

FROM KWAMASHU MAIN TAXI RANK ON MALANDELA ROAD, INTO BHEJANE ROAD, LEFT INTO NYALA ROAD, INTO ITHENDELE DRIVE AND PROCEED TO THE INNER CIRCLE ROUTES WITHIN NTUZUMA AND TO THE RANK ON ITHENDELE DRIVE NEAR BHEKUZULU DRIVE.
6.1.1 ALTERNATIVE ROUTE
FROM KWAMASHU MAIN TAXI RANK ON MALANDELA ROAD, INTO BHEJANE ROAD, LEFT INTO NYALA ROAD, INTO UNDIYAZANA GROVE, INTO INGCEBO DRIVE, RIGHT INTO IBHUCU DRIVE, RIGHT INTO UMBHALANE, RIGHT INTO HOBBIE AVENUE, LEFT INTO ITHENDELE DRIVE AND PROCEED TO THE INNER CIRCLE ROUTES WITHIN NTUZUMA TAKE-OUT AND TO THE END POINT ON ITHENDELE DRIVE NEAR BHEKUZULU DROVE.
6.2. BESTER'S TAXI RANK, LEFT INTO NTUZUMA
FROM BESTER'S TAXI RANK, LEFT INTO NTUZUMA ACCESS ROAD, RIGHT INTO ITHENDELE DRIVE AND PROCEED TO ANY OF THE INNER CIRCLE ROUTE(S) 1 TO 4 ABOVE, AND TO THE END POINT ON ITHENDELE DRIVE AND BHEKUZULU DRIVE TAXI RANK.
6.3. KWAMASHU CROSSROADS TO NTUZUMA
FROM KWAMASHU CROSSROADS TO NTUZUMA
FROM KWAMASHU CROSSROADS TAXI RANK, LEFT INTO MALANDELA ROAD, LEFT INTO KWAMASHU HIGHWAY (M25), LEFT INTO NTUZUMA ACCESS ROAD, RIGHT INTO ITHENDELE DRIVE AND PROCEED TO ANY OF THE INNER CIRCLE ROUTE(S) 1 TO 4 ABOVE, UNTIL THE END POINT ON ITHENDELE NEAR BHEKUZULU DRIVE TAXI RANK.



LGKZNG33-2022-NOV

REGION: ALL

Application Number: APP0146675

Applicant: SM GUMEDE 3) ID NO. 8308125639087

Association: QADI-NYUSWA TAXI OWNERS ASSOCIATION

Existing Licence Holder: ZNM NGCOBO 5)

ID NO. 7702120327089

Type of application: NORMAL TRANSFER 7)

Vehicle Type: MINIBUS 9)

Region: DURBAN WEST 11)

2) Gazette Number: LGKZNG33-2022-NOV

4)

Applicant Address: 242628 MNAMBATHA ROAD NKANYEZINI STORE **BOTHAS HILL**

3660

Existing Licence Holder Address: 6)

SAME AS BELOW

Operating Licence Number: LGKZN1503000738 8)

1 X 15 (SEATED) + 0 (STANDING) 10)

12.1

21004R21004R00047933 - NYUSWA TO PINETOWN
FROM QADI/NYUSWA RANK ALONG UNNAMED ROADS THROUGH SHELELE, MGOGOZI, MABEDLANA, MLAMBO, MKHIZWANE, EZITHOLENI,
MATHEBETHU, MNAMATHA, SHAYAMOYA, SIKHELEKEHLENI, INTO OLD MAIN ROAD PASS VALLEY TRUST, QADI EXTENSION, BOTHA'S HILL, BOTHA'S
HILL STATION, PASS KEARSNEY COLLEGE, INTO MKHIZE ROAD, ASSAGAY ROAD, ALONG THE M13 TO HILLCREST TAXI RANK IN INANDA ROAD,
RETURN TO THE M13, PASS POLICE STATION,HILDENE, WISTON PARK, GILLETS,MAYTIME CENTRE, KLOOF SHOPPING CENTRE, PROCEED ALONG
THE M13 THROUGH FIELD'S HILL TO THE INTERSECTION WITH OLD MAIN ROAD AND RICHMOND ROAD.

ALTERNATE: TURN LEFT INTO OLD MAIN ROAD IN PINETOWN AND PROCEED TO ANDERSON STREET TAXI RANK AND RETURN TO THE STARTING POINT ALONG THE SAME ROUTE IN THE OPPOSITE DIRECTION.

TURN RIGHT INTO RICHMOND ROAD, LEFT INTO TRAFFORD ROAD, HILLCLIMB ROAD, SUZUKA ROAD, KYALAMI ROAD, CIRCUIT ROAD, MALCOLM ROAD, CLARK ROAD, MOSS ROAD, ALEXANDER ROAD, BACK IN TO RICHMOND ROAD, INTO OLD MAIN ROAD, LEFT INTO ANDERSON STREET INTO ANDERSON TAXI RANK AND RETURN TO THE STARTING POINT ALONG THE SAME ROUTE IN THE OPPOSITE DIRECTION.



LGKZNG33-2022-NOV

REGION: ALL

1) Application Number: APP0146686

3) Applicant: M JAICHAND ID NO. 6801195206086

Association: INNERCITY CIRCLE MINIBUS ASSOCIATION

5) Existing Licence Holder: NOT APPLICABLE ID NO. NOT APPLICABLE

7) Type of application: NEW OPERATING LICENCE

9) Vehicle Type: MINIBUS

11) Region: DURBAN CENTRAL

2) Gazette Number: LGKZNG33-2022-NOV

4) Applicant Address: 600 EDEN HEIGHTS 4 MORRISON STREET DURBAN KWAZULU NATAL 4001

6) Existing Licence Holder Address: NOT APPLICABLE

8) Operating Licence Number: NOTAVAILABLE

10) 1 X 15 (SEATED) + 0 (STANDING)

12.1 2206LS2206LS00053080 - DURBAN ALICE STREET AND MARKET TO DURBAN 44 C&D POINT ROAD FROM RANK NO. 44B, SOUTH SIDE OF ALICE STREET AND MARKET ROAD CORNER TO RANK NO. 44D IN POINT ROAD AT FISHER STREET OR TO RANK 44C INTO POINT ROAD AT SOUTHAMPTON STREET.

ALONG ALICE STREET, INTO OLD FORT ROAD, LEFT INTO NMR AVENUE OR STANGER STREET, RIGHT INTO SOMTSEU ROAD, RIGHT INTO BRICKHILL ROAD/PLAYFAIR ROAD, RIGHT INTO OLD FORT ROAD, LEFT INTO BRICKHILL ROAD, INTO POINT ROAD, INTO RANK 44D ON POINT ROAD AT FISHER STREET OR PROCEED TO RANK 44C ONTO POINT ROAD AT SOUTHAMPTON STREET.

FROM RANK 44A, SOUTH SIDE OF LEOPOLD STREET BEFORE MARKET ROAD TO RANK 44D INTO POINT ROAD AT FISHER STREET OR TO RANK 44C INTO POINT ROAD AT SOUTHAMPTON STREET.

INTO MARKET ROAD, LEFT INTO WEST STREET, RIGHT INTO POINT ROAD INTO RANK 44D ON POINT ROAD AT FISHER STREET OR PROCEED TO RANK 44C INTO POINT ROAD AT SOUTHAMPTON STREET.

OB

INTO MARKET ROAD, LEFT INTO WEST STREET, LEFT INTO POINT ROAD, INTO BRICKHILL ROAD, RIGHT INTO SOMTSEU ROAD, RIGHT INTO BRICKHILL ROAD/PLAYFAIR ROAD, RIGHT INTO OLD FORT ROAD, LEFT INTO BRICKHILL ROAD, INTO POINT ROAD, INTO RANK 44D ON POINT ROAD AT FISHER STREET OR PROCEED TO RANK 44C INTO POINT ROAD AT SOUTHAMPTON STREET.

12.2 2206LS2206LS00053081 - DURBAN RANK 44D POINT ROAD TO DURBAN RANKS 44A & 44B
FROM RANK 44D IN POINT ROAD AT FISHER STREET TO RANKS 44A AND 44B, ALONG POINT ROAD, LEFT INTO PINE STREET, RIGHT INTO RUSSELL
STREET, LEFT INTO LEOPOLD STREET, [TO RANK 44A ON, LEOPOLD STREET

OR

INTO CANONGATE ROAD, RIGHT INTO WARWICK AVENUE, INTO CENTENARY ROAD, INTO MARKET ROAD, LEFT INTO ALICE STREET, TO RANK 44B ON SOUTH EAST CORNER OF ALICE STREET AND MARKET ROAD. OR

ALONG POINT ROAD, INTO BRICKHILL ROAD, LEFT INTO SOMTSEU ROAD, LEFT INTO – STANGER STREET, INTO PRINCE ALFRED STREET, RIGHT INTO ORDINANCE ROAD INTO LEOPOLD STREET TO RANK 44A ON LEOPOLD STREET.

OR

FROM SOMTSUE ROAD LEFT INTO NMR AVENUE INTO WALNUT ROAD RIGHT INTO ORDINANCE ROAD – INTO LEOPOLD STREET – TO RANK 44A ON LEOPOLD STREET NEAR BEREA STATION

OR

LEOPOLD STREET, RIGHT INTO WARWICK AVENUE, INTO CENTENARY ROAD, "U" TURN BEFORE SYDENHAM ROAD BACK INTO CENTENARY ROAD, INTO MARKET ROAD, LEFT INTO ALICE STREET, TO RANK 44B ON SOUTH EAST CORNER OF ALICE STREET AND MARKET ROAD.

FROM RANK 44C IN POINT ROAD AT SOUTHAMPTON STREET TO RANKS 44A AND 44B. ALONG POINT ROAD, INTO SHEPSTONE STREET, RIGHT INTO BELL STREET, LEFT INTO PRINCE STREET, INTO GILLESPIE STREET, LEFT INTO WEST STREET - INTO FAREWELL STREET, RIGHT INTO SMITH STREET, RIGHT INTO WARWICK AVENUE.

OR

 $RIGHT\ INTO\ POINT\ ROAD,\ INTO\ BRICKHILL\ ROAD,\ LEFT\ INTO\ SOMTSEU\ ROAD,\ LEFT\ INTO\ -\ STANGER\ STREET,\ INTO\ PRINCE\ ALFRED\ STREET.$

OR

NMR AVENUE INTO WALNUT ROAD – RIGHT INTO ORDINANCE ROAD, INTO LEOPOLD STREET – TO RANK 44A ON LEOPOLD STREET NEAR BEREA STATION.

OR

RIGHT INTO WARWICK AVENUE, INTO CENTENARY ROAD, TURN RIGHT BEFORE SYDENHAM ROAD. BACK INTO CENTENARY ROAD, INTO MARKET ROAD, LEFT INTO ALICE STREET, TO RANK 44B ON SOUTH EAST CORNER OF ALICE STREET AND MARKET ROAD.

OR

ALONG POINT ROAD, INTO SHEPSTONE STREET INTO MAZZEPA STREET, RIGHT WINDER STREET, LEFT INTO POINT ROAD, LEFT INTO PINE STREET, RIGHT INTO RUSSELL STREET, LEFT INTO LEOPOLD STREET TO RANK 44A ON LEOPOLD STREET NEAR BEREA STATION -

OR

RIGHT INTO WARWICK AVENUE, INTO CENTENARY ROAD, "U"TURN BEFORE SYDENHAM ROAD. BACK INTO CENTENARY ROAD, INTO MARKET ROAD, LEFT INTO ALICE STREET, TO RANK 44B ON SOUTH EAST CORNER OF ALICE STREET AND MARKET ROAD. NB: PASSENGERS TO BE PICKED UP/DROPPED OFF ALONG THE ROUTE, ONLY AT TAXI STOPS PROVIDED

2)



GAZETTE

LGKZNG33-2022-NOV

REGION: ALL

Application Number: APP0146694 1)

3) Applicant: K MBAMBO ID NO. 4007175461087

Association: CLERMONT AND KWADABEKA TAXI OWNERS ASS.

Existing Licence Holder: NOT APPLICABLE 5)

ID NO. NOT APPLICABLE

Applicant Address: 4)

Gazette Number: LGKZNG33-2022-NOV

195 10TH STREET CLERMONT

Existing Licence Holder Address: 6)

NOT APPLICABLE

Type of application: NEW OPERATING LICENCE 7)

Vehicle Type: MINIBUS 9) Region: DURBAN WEST 11)

8) Operating Licence Number: LKNKZN0112620

1 X 15 (SEATED) + 0 (STANDING) 10)

12.1 2206PC21004R00048109 - KWADABEKA A TO DURBAN

> FROM KWADABEKA A TAXI RANK, PASSING KK HOSTEL TURN LEFT INTO NORTH ROAD, TURN RIGHT INTO 3RD AVENUE JOIN DINKELMAN ROAD, JOINING OTTO VOLEK ROAD, JOIN STAPLETON ROAD, JOIN M13, JOIN N3 TURN RIGHT INTO WESTERN FREEWAY, TURN RIGHT INTO GREY STREET TURN LEFT INTO WEST STREET, TURN LEFT INTO ALIWAL STREET, TURN LEFT INTO PINE STREET, TURN RIGHT INTO RUSSEL STREET, TURN LEFT INTO LEFT INTO PINE STREET, TURN RIGHT INTO RUSSEL STREET, TURN LEFT INTO LEFT INTO LEFT INTO LEFT INTO LEFT INTO CANNONGATE ROAD ALONG N3 OFF RAMP AND USING THE SAME ROUTE IN THE OPPOSITE DIRECTION AND PROCEED TO KWA-DABEKA "A" TAXI RANK.

12.2 21004R2206RK00048118 - CLERMONT TO DURBAN

> FROM CLERMONT TAXI RANK TURN RIGHT INTO CLERMONT ROAD, JOIN POSSELT ROAD, TURN LEFT INTO OTTO VOLEK ROAD JOIN STAPLETON ROAD, TURN RIGHT INTO M13 JOIN N3, WESTERN FREE WAY, TURN RIGHT INTO GREY STREET, TURN LEFT INTO WEST STREET, TURN LEFT INTO ALIWAL STREET, TURN LEFT INTO PRIE STREET, TURN RIGHT INTO RUSSELL STREET, TURN LEFT INTO LEOPOLD STREET, JOIN MARKET STREET, UNIVERSITY AVENUE TURN RIGHT INTO RANK NO.231 WARWICK AVENUE AND RETURN WITH WARWICK AVENUE, TURN LEFT INTO CANNONGATE ROAD ONTO N3 OFF RAMP AND USE SAME ROUTE TO CLERMONT TAXI RANK

12.3 21004R2206RK00048119 - CLERMONT TO PINETOWN

FROM CLERMONT TAXI RANK TURN RIGHT INTO CLERMONT ROAD JOIN POSSELT ROAD JOIN SHEPSTONE ROAD, TURN RIGHT INTO CROMPTON STREET, TURN RIGHT INTO UNION LANE, TURN LEFT INTO GLENUGIE ROAD JOIN MOODIE STREET, TURN RIGHT INTO HILL STREET INTO HILL STREET TAXI RANK.

RETURN

FROM HILL STREET TURN LEET INTO MOODIE STREET JOIN GLENLIGIE ROAD. TURN RIGHT INTO LAUTH STREET. TURN LEET INTO CROMPTON STREET, TURN LEFT INTO SHEPSTONE ROAD JOIN POSSELT ROAD JOIN CLERMONT ROAD TURN RIGHT INTO NORTH ROAD TO CLERMONT TAXI

12.4 21004R2206P900048120 - CLERMONT TO WESTMEAD

> FROM CLERMONT TAXI RANK TURN INTO CLERMONT ROAD JOIN POSSELT ROAD JOIN SHEPSTONE ROAD, TURN RIGHT INTO CROMPTON STREET, TURN RIGHT INTO LAUGHT STREET, TURN LEFT INTO GLENUGIE ROAD, TURN LEFT INTO OLD MAIN ROAD, JOIN RICHMOND ROAD, TURN RIGHT INTO TRAFFORD ROAD JOIN GOODWOOD ROAD, TURN LEFT INTO MAHOGANY ROAD A TO A DESIGNATED TAXI STOP AND RETURN ALONG THE SAME ROUTE TO CLERMONT TAXI BANK.

> FROM CLERMONT TAXI RANK TURN RIGHT INTO CLERMONT ROAD JOIN POSSELT ROAD JOIN SHEPSTONE ROAD, TURN RIGHT INTO CROMPTON STREET, TURN RIGHT INTO LAUTH STREET, TURN LEFT INTO GLENUGIE ROAD, TURN RIGHT INTO OLD MAIN ROAD JOIN RICHMOND ROAD, TURN RIGHT INTO TRAFFORD ROAD JOIN HILLCLIMB ROAD TO MONZA TO A DESIGNATED TAXI STOP AND RETURN TO CLERMONT TAXI RANK ALONG THE

FROM CLERMONT TAXI RANK TURN RIGHT INTO CLERMONT ROAD JOIN POSSELT ROAD SHEPSTONE ROAD, TURN RIGHT INTO CROMPTON STREET, TURN RIGHT INTO LAUTH STREET, TURN LEFT INTO GLENUGIE ROAD TURN RIGHT INTO OLD MAIN ROAD JOIN RICHMOND ROAD, TURN RIGHT INTO ALEXANDER ROAD, TURN LEFT TO MALCOLM ROAD, TURN LIGHT INTO CIRCUIT ROAD, TURN RIGHT INTO CLARK ROAD, TURN LEFT INTO ALEXANDER ROAD TO A DESIGNATED TAXI STOP AND RETURN ALONG THE SAME ROUTE TO CLERMONT TAXI RANK.

12.5 21004R2206P900048121 - CONDITIONS

GENERAL CONDITIONS APPLICABLE TO ALL ROUTES:

1).PASSENGERS MAY BE PICKED UP AND/OR SET DOWN ONLY AT DESIGNATED TAXI RANKS OR TAXI STOPS, WHICH SHALL EXCLUDE BUS STOPS.

2) ON THE INBOUND TRIP TO DURBAN, NO PASSENGERS MAY BE PICKED UPEN ROUTE FROM ENTERING THE N3, UNTIL REACHING UNIVERSITY

AVENUE TAXI RANK NO.231
3) ON THE TRIP TO MOLWENI WYEBANK, NO PASSENGERS MAY BE SET DOWN UNTIL REACHING M13.
4) ENTRY OR RANKING ON PRIVATE PROPERTY IS NOT PERMITTED WITHOUT THE WRITTEN PERMISSION OF THE LANDLORD, A COPY OF WHICH

4) ENTITY OH HANKING ON PHIVATE FROM THE TOTAL THE TOTAL

OF AT HANKS, WHETHER ON-STREET OF OFF-STREET, ONLY THE TAXIS THAT CAIN BE ACCOMMADATED IN THE DEMARCATED AREA MAY OCCOP RANK, EXCESS VEHICLES MUST HOLD ELSEWHERE. 7)RANK PERMITS OR LETTERS OF AUTHORITY MUST BE PRODUCED IN RESPECT OF ALL RANKS IN MUNICIPAL AREAS, IN PARTICULAR MAJOR TOWNS AND CITIES AND IN PARTICULAR INTER-PROVINCIAL DESTINATIONS.

10 MNS AND CITIES AND IN PARTICULAR IN IER-PROVINCIAL DESTINATIONS.

8) THE ALLOCATION OF ANY ROUTE OR PORTION OF ROUTE IS SUBJECT TO THE CONDITION THAT IT HAS BEEN APPROVED AND ALLOCATED IN GOOD FAITH AND THAT SUCH ROUTE WILL BE INVALID SHOULD IT TRANSPIRE THAT THE ROUTE OR PORTION THERE OF WILL, OR HAS CAUSED CONFLICT DUE TO IT HAVING BEEN APPROVED BASED ON INCORRECT OR FALSE INFORMATION SUPPLIED TO THE BOARD OR AS RESULT OF AN ERROR. IN SUCH INSTANCE THE OPERATING LICENCE MUST BE RETURNED TO THE BOARD FOR CORRECTION.

9) THE VEHICLE MUST BE COVERED BY MOTOR VEHICLE INSURANCE AS WELL AS PERSONAL LIABILITY INSURANCE.

12.6 2206PC2206RK00050236 - KWADABEKA A TO PINETOWN

> FROM KWADABEKA A TAXI RANK, PASSING KK HOSTEL TURN LEFT INTO NORTH ROAD, TURN LEFT INTO 3RD AVENUE JOINING DINKELMAN ROAD, TURN RIGHT INTO SHEPSTONE ROAD, TURN RIGHT INTO CROMPTON STREET, TURN RIGHT INTO UNION LANE, TURN LEFT INTO GLENUGIE ROAD JOINING MOODIE STREET, TURN LEFT INTO HILL STREET, INTO HILL STREET TAXI RANK AND RETURN WITH HILL STREET, TURN LEFT INTO MOODIE STREET JOIN GLENUGIE ROAD TURN RIGHT INTO LAUTH STREET, TURN LEFT INTO CROMPTON STREET, TURN LEFT INTO SHEPSTONE ROAD TURN RIGHT INTO DINKELMAN ROAD TURN LEFT INTO NORTH ROAD, AND PROCEED TO KWA-DABEKA A TAXI RANK.



LGKZNG33-2022-NOV

REGION: ALL

12.7 | 2206PC2206RK00050238 - KWADABEKA D TO PINETOWN

FROM KWA DABEKA, D TAXI RANK, PASSING KWA- DABEKA CLINIC TURN RIGHT INTO NORTH ROAD, TURN RIGHT INTO 3RD AVENUE JOIN DINKELMAN ROAD, TURN RIGHT INTO SHEPSTONE ROAD, TURN RIGHT INTO CROMPTON STREET, TURN RIGHT INTO UNION LANE, TURN LEFT INTO GLENUGIE ROAD JOIN MOODIE STREET, TURN RIGHT INTO HILL STREET, TURN LEFT INTO HILL STREET, TURN LEFT INTO MOODIE STREET, TURN LEFT INTO HILL STREET, TURN LEFT INTO STREET,

12.8 2206PC2206LS00050241 - KWADABEKA D TO DURBAN

FROM KWADABEKA D TAXI RANK, PASSING KWADABEKA CLINIC TURN RIGHT INTO NORTH ROAD, TURN RIGHT INTO 3RD AVENUE, JOIN DINKLEMAN ROAD, JOIN OTTO VOLEK ROAD, JOIN STAPLETON ROAD, TURN LEFT TO M13, JOIN N3, WESTERN FREE WAY, TURN RIGHT INTO GREY STREET, TURN LEFT INTO WEST STREET, TURN LEFT INTO ALIWAL STREET, TURN LEFT INTO PINE STREET, TURN RIGHT INTO RUSSEL STREET, TURN LEFT INTO LEOPOLD STREET, TURN RIGHT INTO CITY MARKET, UNIVERSITY AVENUE, TURN RIGHT INTO RANK NO. 231 WARWICK AVENUE AND RETURN WITH WARWICK AVENUE, TURN LEFT INTO CANNONGATE ROAD ALONG N3 OFF RAMP AND USING THE SAME ROUTE IN THE OPPOSITE DIRECTION AND PROCEED TO KWADABEKA D TAXI RANK.

12.9 2206PC2206LS00050243 - KK HOSTEL TO DURBAN

FROM KK TAXI RANK TURN LEFT INTO NORTH ROAD, TURN RIGHT INTO 12TH STREET JOIN DINKELMAN ROAD JOIN OTTO VOLEK ROAD, JOIN STAPLETON ROAD, TURN RIGHT INTO M13 JOIN N3, TURN RIGHT INTO WESTERN FREEWAY, TURN RIGHT INTO GREY STREET, TURN LEFT INTO LEFT INTO WESTERET, TURN LEFT INTO AILWAL STREET, TURN LEFT INTO PINE STREET, TURN RIGHT INTO RUSSEL STREET, TURN LEFT INTO LEOPOLD STREET, TO CITY MARKET, UNIVERSITY AVENUE, TURN RIGHT INTO RANK NO. 231/ WARWICK AVENUE AND RETURN WITH WARWICK AVENUE WARWICK AVENUE

12.10 2206PC2206RK00050246 - KK HOSTEL TO PINETOWN

FROM KK RANK TURN LEFT INTO NORTH ROAD, TURN RIGHT INTO 12TH STREET, JOIN DINKELMAN ROAD, TURN RIGHT INTO SHEPSTONE ROAD, TURN RIGHT INTO CROMPTON STREET, TURN RIGHT INTO HILL STREET INTO GLENUGIE ROAD, JOIN MOODIE STREET, TURN LEFT INTO HILL STREET INTO HILL STREET TAXI RANK AND RETURN WITH HILL STREET, TURN LEFT INTO MOODIE STREET, JOIN GLENUGIE ROAD, TURN RIGHT INTO LAUTH STREET, TURN LEFT INTO CROMPTON STREET, TURN LEFT INTO SHEPSTONE ROAD, TURN RIGHT INTO DINKELMAN ROAD, TURN RIGHT INTO 1ST AVENUE, TURN LEFT INTO NORTH ROAD, TURN RIGHT INTO AND INTO KK TAXI RANK.

12.11 2206PC2206RK00050247 - KK HOSTEL TO WESTMEAD

FROM KK TAXI RANK TURN LEFT INTO NORTH ROAD, TURN RIGHT INTO 12TH STREET, JOIN DINKELMAN ROAD, TURN RIGHT INTO SHEPSTONE ROAD, TURN LEFT INTO CROMPTON STREET, TURN RIGHT INTO LAUTH STREET, TURN LEFT INTO GLENUGIE ROAD, TURN RIGHT INTO OLD MAIN ROAD, RICHMOND ROAD, TURN RIGHT INTO TRAFFORD STREET, JOIN GOODWOOD ROAD, TURN LEFT INTO MAHOGANY ROAD TO A DESIGNATED TAXI STOP AND RETURN ALONG THE SAME ROUTE TO KK TAXI RANK.

FROM KK TAXI RANK TURN LEFT INTO NORTH ROAD, TURN RIGHT INTO 12TH STREET JOIN DINKELMAN
ROAD, TURN RIGHT INTO SHEPSTONE ROAD, TURN RIGHT INTO CROMPTON STREET, TURN RIGHT INTO LAUGHT STREET, TURN LEFT INTO
GLENUGIE ROAD, TURN RIGHT INTO OLD MAIN ROAD, RICHMOND ROAD, TURN RIGHT INTO TRAFFORD STREET JOIN HILLCLIMB ROAD, TO MONZA
ROAD TO A DESIGNATED TAXI STOP, AND RETURN ALONG THE SAME ROUTE TO KK TAXI RANK.

FROM KK TAXI RANK TURN LEFT INTO NORTH ROAD, TURN RIGHT INTO 3RD AVENUE JOIN DINKELMAN ROAD, TURN RIGHT INTO SHEPSTONE ROAD, TURN RIGHT INTO CROMPTON STREET, TURN RIGHT INTO LAUGHT ROAD, TURN LEFT INTO GLENUGIE ROAD, TURN RIGHT INTO OLD MAIN ROAD, RICHMOND ROAD, TURN RIGHT INTO ALEXANDER ROAD, TURN LEFT INTO MALCOM ROAD, TURN RIGHT INTO CIRCUIT ROAD, TURN RIGHT INTO CLARK ROAD, TURN LEFT UNTO ALEXANDER ROAD TO A DESIGNATED TAXI STOP, AND RETURN ALONG THE SAME ROUTE TO KK TAXI RANK.



LGKZNG33-2022-NOV

REGION: ALL

Application Number: APP0146716 1)

Applicant:

BHUDLENI TRADING CC 3)

ID NO. 2009/04691/23
Association: LAMONTVILLE TAXI OWNERS ASSOCIATION

Existing Licence Holder: CC NDOKWENI 5)

ID NO. 6412035553081

Gazette Number: LGKZNG33-2022-NOV 2)

4) Applicant Address: YELLOWWOOD PARK

Existing Licence Holder Address: 6)

P O BOX 42018 LAMONTVILLE KWAZULU-NATAL

Operating Licence Number: LGKZN1203001732 8)

1 X 15 (SEATED) + 0 (STANDING) 10)

Type of application: NORMAL TRANSFER 7)

Vehicle Type: MINIBUS 9) Region: NINGIZMU 2 11)

12.1 2202IW2206LS00053719 - LAMONTVILLE TO DURBAN

1.JOIN LUSHEZI ROAD, TURN LEFT HADEBE STREET MBHELE STREET. JOIN MHLONGO ROAD, TURN LEFTHULL ROAD, RIGHT KAULA ROAD, LEFT TO KULU STREET, GWALA STREET, RIGHT INTO THE ON-RAMP TO INKOSI ALBERT LUTHULI FREEWAY (MA), LEFT INTO MOORE ROAD OFF-RAMP, ALONG MOORE ROAD, RIGHT INTO WARWICK AVENUE AND PROCEED TURNING RIGHT INTO TOMATO HALL TAXI RANK IN WARWICK AVENUE.

2 SAME AS ABOVE, WARWICK AVENUE, RIGHT INTO ALICE STREET, RIGHT INTO SOLDIERS WAY AND PROCEED TO SOLDIERS WAY TAXI RANK.
ALTERNATIVE (1) (M4), RIGHT INTO WEST STREET, RIGHT INTO POINT ROAD, RIGHT INTO BAYTERRACE, RIGHT INTO SHEPSTONE STREET, LEFT
INTO PINE STREET, RIGHT INTO FIELD STREET AND PROCEED TO SOLDIERS WAY TAXI RANK. ALONG PINE STREET, RIGHT INTO RUSSELL STREET,
LEFT INTO LEOPOLD STREET, LEFT INTO MARKET ROAD, RIGHT INTO A SERVICE ROAD BEHIND ENGLISH MARKET AND PROCEED TO TOMATO HALL
TAXI RANK IN WARWICK AVENUE. RESTRICTION: NO PICKING UP OF PASSENGERS ALONG WEST STREET.

3. SWINTON ROAD (S.J. SMITH HOSTEL) TO DURBAN FROM SWINTON ROAD RANK EITHER ACROSS TO LEICESTER ROAD, RIGHT GRIMSBY ROAD TO 3. SWINTON ROAD (3.3. SWINTH ROSTEL) TO DURBAIN FROM SWINTON ROAD RAINE ETHER ACROSS OF LEICESTER ROAD, RIGHT GININGST ROAD TO JOIN SOUTH COAST ROAD, RIGHT SWINTER ROAD, RIGHT SOUTH COAST ROAD, LEFT MY, RIGHT SARNIA ROAD, RIGHT IMBILO ROAD, RIGHT INTO RIGHT BEREA ROAD, LEFT WARWICK AVENUE, RIGHT ALICE STREET, RIGHT SOLDIERS WAY, TURN LEFT TO COMMERCIAL ROAD, RIGHT INTO WALNUT ROAD, RIGHT INTO PINE STREET, RIGHT INTO FILED STREET, RIGHT SOLDIERS WAY TAXI RANK OR TOMATO HALL TAXI RANK USING ALTERNATIVE ROUTE (1) ABOVE. RETURN JOURNEY, DURBAN TO LAMONTVILLE TOMATO HALL TAXI RANK (WARRICK AVENUE) WEST STREET, RIGHT INTO WILLIAMS ROAD, LEFT INTO MOORE ROAD, INTO INKOSI ALBERT LUTHULU FREEWAY (M4), LEFT INTO HIMALAYAS ROAD, OFF-RAMP, RIGHT INTO HIMALAYAS ROAD, INTO PENDLEBURY ROAD, INTO HULL ROAD AND PROCEED TO LAMONTVILLE USING ROUTE (1) OR (4) IN

2202IW2202IU00053720 - LAMONTVILLE TO MEREBANK

FROM LAMONTVILLE / GIJIMA / MATHEBULA ROAD, JOIN LUSHEZI ROAD, TURN LEFT INTO HADEBE STREET, RIGHT INTO MBHELE STREET AND JOING MHLONGO ROAD, LEFT INTO HULL ROAD OR RIGHT INTO KAULA ROAD, LEFT INTO KULU STREET, LEFT INTO GWALA STREET, RIGHT INTO HULL ROAD AND INTO PENDLEBURY ROAD, TURN LEFT INTO LEICESTER ROAD, LEFT INTO CREWE ROAD, DROP OFF AND BACK TO LEICESTER ROAD, LEFT INTO PENDLEBURY ROAD, LEFT INTO SOUTH COAST ROAD, LEFT INTO GRIMSBY ROAD, LEFT INTO LEICESTER, RIGHT INTO GRIMSBY ROAD, RIGHT INTO SOUTH COAST ROAD AND PROCEED TO AN APPROVED TAXI RANK ON SOUTH COAST ROAD.

RETURN JOURNEY - DURBAN TO LAMONTVILLE TAMATO HALL TAXI RANK (WARWICK AVENUE) WEST STREET, RIGHT INTO WILLIAMS ROAD, LEFT INTO MOORE ROAD, INTO INKOSI ALBERT LUTHULI FREEWAY (M4), LEFT INTO HIMALAYAS ROAD, OFF RAMP, RIGHT INTO HIMALAYAS ROAD, INTO PENDLEBURY ROAD, INTO HULL ROAD AND PROCEED TO LAMONTVILLE OR IN REVERSE

SOLDIERS WAY, RIGHT INTO PINE STREET, LEFT INTO BROAD STREET, RIGHT INTO SMITH STREET INTO INKOSI ALBERT LUTHULI FREEWAY (M4)

FIELD STREET, LEFT INTO LEOPOLD STREET, LEFT INTO MARKET ROAD, INTO WILLIAMS ROAD, LEFT INTO MOORE ROAD, INTO INKOSI ALBERT LUTHULI (M4), LEFT INTO HIMALAYAS ROAD, OFF-RAMP RIGHT INTO HIMALAYA ROAD, PENDLEBURY ROAD, INTO HULL ROAD AND PROCEED TO LAMONTVILLE.

12.3 2206LS2202IW00053721 - SOLDIER'S WAY TAXI RANK TO LAMONTVILLE.

FROM SOLDIERS WAY, RIGHT INTO PINE STREET, LEFT INTO BROAD STREET, RIGHT INTO SMITH STREET INTO INKOSI ALBERT LUTHULI FREEWAY (M4) FIELD STREET, LEFT INTO LEOPOLD STREET, LEFT INTO MARKET ROAD, INTO WILLIAMS ROAD, LEFT INTO MOORE ROAD INTO INKOSI ALBERT LUTHULI (M4) LEFT INTO HIMALAYA ROAD OFF-RAMP, RIGHT INTO HIMALAYA ROAD, PENDLEBURY ROAD INTO HULL ROAD AND PROCEED TO LAMONTVILLE USING ROUTES (1) OR (4).

12.4

2206LS2206LS00053882 - CHARTER SERVICE FROM LAMONTVILLE TAXI RANK TO POINT WITHIN THE PROVINCE OF KZN ONLY. NO PICKING UP OR SETTING DOWN OF PASSENGERS EN ROUTE.



LGKZNG33-2022-NOV

REGION: ALL

4)	Application Number: APP0146729	0)	Gazette Number: LGKZNG33-2022-NOV	
1)	••	2)		
3)	Applicant: VB DLAMINI ID NO. 6501315655085 Association: MADADENI TAXI OWNERS ASSOCIATION	4)	Applicant Address: P O BOX 10721 NEWCASTLE KWAZULU-NATAL 2940	
5)	Existing Licence Holder: NOT APPLICABLE ID NO. NOT APPLICABLE	6)	Existing Licence Holder Address: NOT APPLICABLE	
7)	Type of application: NEW OPERATING LICENCE	8)	Operating Licence Number: LGKZN0103000884	
9)	Vehicle Type: MINIBUS	10)	1 X 13 (SEATED) + 0 (STANDING)	
11)	Region: AMAJUBA			
12.1	2100F52207J510057625 - NEWCASTLE (MADADENI 6) TO VRYHEID FROM NEWCASTLE TAXI RANK IN NEWCASTLE PROCEED STRAIGHT ACROSS TERMINUS STREET, INTO VOORTREKKER STREET, TURN LEFT AT KIRKLAND STREET, TURN RIGHT AT ALLAN STREET (MAIN STREET) PROCEED STRAIGHT VIA ARBOR PARK SUBURBS, TURN LEFT ENTER N11 ROAD PROCEED STRAIGHT, TURN RIGHT INTO P483 PROCEED STRAIGHT TURN LEFT AT CAVERN ROBOT TO (PICK UP POINT) SECTION 6 RETURN THE SAME ROAD TO CAVERN ROBOT, TURN LEFT AT ROBOT, ENTER P483 ROAD TO CAVERN ROBOT TURN RIGHT AT UTRECHT, TURN RIGHT AT UTRECHT ROAD INTERSECTION ENTER R34 ROAD PROCEED.			
12.2	2100F52202EN10057626 - NEWCASTLE TO ESTCOURT FROM NEWCASTLE APPROVED TAXI RANK, TURN RIGHT AT VOORTREKKER, TURN LEFT TO KIRKLAND STREET, TURN RIGHT ENTER ALLEN STREET, TURN RIGHT TO N11, TURN LEFT TO HELPMEKKAR, TURN TO PETERS ROAD, TURN RIGHT TO COLENSE ROAD, TURN LEFT TO R103, ENTER ALEXANDRA ROAD, TURN RIGHT TO HARDING STREET ENTER APPROVED ESTCOURT TAXI RANK. RETURN WITH THE SAME ROUTE TO NEWCASTLE.			
12.3	2100F52100BF10057627 - NEWCASTLE TO LADYSMITH. FROM NEWCASTLE APPROVED TAXI RANK PROCEED ACROSS TERMINUS STREET ENTER VOORTREKKER STREET TURN LEFT AT KIRKLAND STREET, TURN RIGHT ENTER ALLEN STREET, TURN RIGHT TO N11 JOIN CRAWCHAW STREET, TURN LEFT ENTER LADYSMITH APPROVED TAXI RANK RETURN WITH THE SAME ROUTE TO NEWCASTLE.			
12.4	2100F522068T10057628 - NEWCASTLE TO PITERMARITZBURG. FROM NEWCASTLE APPROVED TAXI RANK PROCEED ACROSS TERMINUS STREET, ENTER VOORTREKKER STREET, TURN LEFT TO KIRKLAND STREET, TURN RIGHT ENTER ALLEN STREET, TURN LEFT TO N11, TURN LEFT TO HELPMEKKAR ROAD, TURN RIGHT TO PETERS ROAD THROUGH INDUSTRIAL, TURN RIGHT TO COLENSO ROAD, TURN RIGHT TONS, TURN LEFT TO CHURCH STREET, TURN LEFT TO EAST STREET ENTER PIETERMARITZBURG APPROVED TAXI RANK. RETURN WITH THE SAME ROUTE TO NEWCASTLE.			
12.5	2202BR2202BR00057631 - MADADENI TO ALL SECTIONS FROM MADADENI SHOPPITE SHOPPING CENTRE TO ALL SECTIONS WITHIN MADADENI TOWNSHIP. PICK AND DROP TO AND FROM AND TURN TO MADADENI SHOPPING SHOPPING CENTRE.			
12.6	2202BQ2100F500057632 - NEWCASTLE TAXI RANK TO NEWCASTLE TOWNLANDS FROM TAXI RANK INTO TERMINUS STREET TURN LEFT AT VOORTREKKER STREET TURN LEFT INTO KIRKLAND STREET, TURN LEFT INTO ALLEN STREET, PROCEED STRAIGHT TURN RIGHT AT DRAKENSBURG DRIVE PROCEED STRAIGHT, VIA MONTE VISTA, TURN LEFT INTO AQUAMARINE DRIVE, TURN RIGHT INTO AMETHYST ROAD PROCEED STRAIGHT TURN RIGHT AT DRAKENSBURG DRIVE, TURN LEFT INTO VICTORIA ROAD PROCEED STRAIGHT VIA AMAJUBA LODGE, CHECKERS SHOPPING CENTRE, TURN RIGHT AT ROBOT INTO ALLEN STREET PICK AND DROP TO AND FROM. RETURN WITH SAME ROUTE TO NEWCASTLE TAXI RANK.			
12.7	2100F521005B10057640 - NEWCASTLE TO EMPANGENI. FROM MADADENI SECTION 6 AND NEWCASTLE TAXI RANK. FROM NEWCASTLE TAXI RANK PROCEED ACROSS TERMINUS STREET INTO VOORTREKKER STREET, TURN LEFT AT KIRKLAND STREET, TURN RIGHT AT ALLEN STREET PROCEED STRAIGHT VIA ARBOR PARK SUBURB, TURN LEFT INTO N11 ROAD PROCEED STRAIGHT TURN RIGHT TO P483 ROAD VIA BLAAUBOSCH OSIZWENI TO UTRECHT, TURN RIGHT AT UTRECHT ROAD INTERSECTION ENTER R34 ROAD PROCEED STRAIGHT TURN LEFT AT BLOODRIVER ENTER R33 ROAD AND R34 PROCEED STRAIGHT VIA STILWATER BP GARAGE ON ROAD TO VRYHEID, TURN RIGHT AT CROSS ROADS BEFORE ENTERING VRYHEID PROCEED ON R34 ROAD VIA VRYHEID PROCEED STRAIGHT VIA MELMOTH, TURN LEFT AT ENKWALINI NDUNDULU AREA PROCEED STRAIGHT ON R34 ENTER EMPANGENI MAIN ROAD TURN RIGHT AT BOXER SHOPPING CENTER ENTER 74? TAXI RANK EMPANGENI, RETURN SAME ROUTE TO MADADENI SECTION 6 NEWCASTLE.			
12.8	2100F571005R10057656 - NEWCASTLE TO FRANKFORT			
	FROM NEWCASTLE TAXI RANK EXIT WITH VOORTREKKER STREET AND TUF AND TURN LEFT TO ROAD R34 TURN RIGHT TO R103 AND TURN LEFT TO R3 NAMAHADI STREET ENTER INTO APPROVED TAXI RANK IN FRANKFORT AND	4 ENTER	R WITH BACK STREET FRANKFORT WITH RIGHT AND TURN RIGHT	
12.9	2100F52202BQ00057662 - NEWCASTLE TO NORMANDEEN			
	FROM NEWCASTLE TAXI RANK EXIT WITH TERMINUS STREET TURN LEFT W LENNOXTON WITH ROAD P39 TO NORMANDIEN PICK AND DROP RETURNING			
12.10	2202BQ2207B500057663 - NEWCASTLE TO UTRECHT			
	FROM NEWCASTLE TAXI RANK WITH VOORTREKKER STREET TURN LEFT TO LEFT TO JOIN N11 ROAD TURN RIGHT TO UTRECHT ROAD AND TURN LEFT SAME ROUTE.			



LGKZNG33-2022-NOV

REGION: ALL

2202BR2202BR00057621 - MADADENI TO MADADENI (SIBHASHA KILBARCHAN)

FROM NEWCASTLE TAXI RANK, TURN LEFT INTO TERMINUS STREET, TURN RIGHT AT VOORTREKKER STREET, TURN LEFT AT KIRKLAND STREET,

ALTERNATIVE.

FROM NEWCASTLE TAXI RANK, TURN RIGHT AT TERMINUS STREET, TURN LEFT AT SUTHERLAND STREET, TURN LEFT AT HOSPITAL VIA PROVINCIAL HOSPITAL NEWCASTLE PRISON TURN RIGHT INTO ALLEN STREET, PROCEED TURN RIGHT INTON11 LADYSMITH ROAD, TURN RIGHT TO INDIAN VILLAGE RETURN SAME ROUTE ACROSS N11, LEFT INTO KILBARCHEN VILLAGE, TURN LEFT AT 4TH AVENUE RETURN SAME ROUTE TURN LEFT INTO INGAGANE ROAD, TURN LEFT TO KILBARCHEN GOLF CLUB RETURN SAME ROUTE TURN LEFT, AT BUTHELEZI STREET VIA OLD POWERSTATION. PROCEED STRAIGHT INTO INGAGANE TOWNSHIP TURN LEFT INTO INGAGANE CLUB INTO 3RD AVENUE AT INGAGANE TOWNSHIP OFFICE RETURN WITH SAME ROUTE TO MADADENI.

ALTERNATIVE

ROUTE TO NEWCASTLE.

ROUTE FROM NEWCASTLE TAXI RANK PROCEED ACROSS TERMINUS STREET, TURN LEFT AT VOORTREKKER STREET, TURN RIGHT AT KIRKLAND STREET, PROCEED STRAIGHT TURN LEFT AT SUTHERLAND STREET VIA PICK N PAY SHOPPING CENTER VIA TECHNIKON SA. TURN LEFT AT HOSPITAL STREET PROCEED STRAIGHT TURN RIGHT ALLEN STREET VIA ARBOD PARK SUBURB, TURN LEFT ENTER N11 TURN RIGHT INTO P483 ROAD TO MADADENI, OSIZWENI AND UTRECHT, TURN RIGHT KARBOCHEM VIA KARBOCHEM PROCEED STRAIGHT VIA ROY POINT CEMETERY, PROCEED STRAIGHT ENTER VEZIBUHLE SETLEMENT (KNOWN AS EMPONGPONGWENI) RETURN WITH THE SAME ROUTE TO NEWCASTLE APPROVED TAXI RANK. ALTERNATIVE TO ROUTE 11TURN RIGHT TO BALLANGEIGCH AND RETURN AND TURN LEFT TO VEZIBUHLE

12.12 2100F52202BQ00057623 - NEWCASTLE TO NEWCASTLE (IMPONDO/BAHLOKAZI)

FROM NEWCASTLE APPROVED TAXI RANK, TURN RIGHT AT TERMINUS STREET, TURN LEFT AT GURTHERLAND STREET, TURN RIGHT AT SCOTTS STREET, VIA PICK N PAY SHOPPING CENTRE, PROCEED STRAIGHT VIA CAPRICORNA HOTEL, ENTER BOUNDARY STREET AT LENOXTON TOWNSHIP, PROCEED VIA CALTEX GARAGE (PETROL), VIA RICHVIEW CIVIC HALL, VIA BABS SCRAP YARD, VIA NCANDU COMBINED SCHOOL, TURN LEFT AT CHEMSFORD ROAD, VIA FARMERS ASSOCIATION AUCTION SALE, TURN RIGHT TO ROAD 502 TO EKUSENI YOUTH DEVELOPMENT CENTRE, ENTER CHEMPSFORD ROAD, PROCEED STRAIGHT. AT CHEMPSFORD DAM, TURN RIGHT INTO ROAD R621 TO BAHLOKAZI HIGH SCHOOL. RETURN WITH THE SAME ROAD R621 FROM HAIGH SCHOOL VIA CHEMSFORD WATER WORKS. RETURN WITH THE SAME ROUTE FROM GIJIMA SCHOOL R621, TURN RIGHT AT CHELMSFORD DAM. RETURN WITH THE SAME ROUTE APPROVED TAXI RANK.

2100F52207GY10057636 - NEWCASTLE TO NQUTU 12.13 FROM APPROVES TAXI RANK IN NEWCASTLE PROCEED STRAIGHT ACROSS TERMINUS STREET INTO VOORTREKKER STREET, TURN LEFT AT KIRKLAND STREET, TURN RIGHT AT ALLEN STREET PROCEED STRAIGHT, VIA ARBOR PARK SUBURB, TURN LEFT ENTER N11 ROAD THEN TURN RIGHT INTO P483 ROAD VIA OSIZWENI ROAD TO UTRECHT, TURN RIGHT AT UTRECHT ROAD INTERSECTION ENTER R34 ROAD PROCEED STRAIGHT AT BLOOD RIVER CROSSROAD PROCEED ACROSS R33 ROAD ENTER P54 ROAD TO NOUTHU APPROVED TAXI RANK DESTINATION, RETURN SAME

12.14 2202BQ2207J810057637 - NEWCASTLE TO PAULPIETERSBURG 2202B0220/J81005/637 - NEWCASTLE TO PAULPIETERSUNG
FROM NEWCASTLE TAXI RANK, PROCEED STRAIGHT ACROSS TERMINUS STREET INTO VOORTREKKER STREET PROCEED STRAIGHT, TURN LEFT AT
KIRKLAND STREET, TURN RIGHT AT ALLEN STREET PROCEED STRAIGHT VIA ARBOR PARK SUBURB, TURN LEFT ENTER N11 ROAD PROCEED
STRAIGHT, TURN RIGHT INTO P483 VIA OSIZWENI TO UTRECHT, TURN RIGHT AT UTRECHT ROAD INTERSECTION ENTER R34 ROAD PROCEED
STRAIGHT, TURN LEFT AT BLOOD RIVER ENTER R33 ROAD AND R34 PROCEED STRAIGHT TO VRYHEID, TURN LEFT AT STILWATER BP GARAGE
PROCEED STRAIGHT ENTER R33 ROAD TO PAULPIETERSBURG TURN RIGHT AT KRUGER STREET PROCEED STRAIGHT ENTER PAULPIETERSBURG

TAXI RANK. RETURN SAME ROUTE TO NEWCASTLE.

2202B02207JB10057638 - FROM NEWCASTLE TAXI RANK, PROCEED STRAIGHT ACROSS TERMINUS STREET INTO VOORTREKKER STREET PROCEED STRAIGHT, TURN LEFT AT KIRKLAND STREET, TURN RIGHT AT ALLEN STREET PROCEED STRAIGHT VIA ARBOR PARK SUBURB, TURN LEFT ENTER N11 ROAD PROCEED STRAIGHT, TURN RIGHT INTO PASS VIA OSIZWENI TO UTRECHT, TURN RIGHT AT UTRECHT ROAD INTERSECTION ENTER R34 ROAD PROCEED STRAIGHT, TURN LEFT AT STILWATER R35 ROAD AND R34 PROCEED STRAIGHT TO VRYHEID, TURN LEFT AT STILWATER BP GARAGE PROCEED STRAIGHT ENTER R33 ROAD TO PAULPIETERSBURG TURN RIGHT AT KRUGER STREET PROCEED STRAIGHT ENTER PAULPIETERSBURG TAXI RANK. RETURN SAME ROUTE TO NEWCASTLE



LGKZNG33-2022-NOV

REGION: ALL

Application Number: APP0146736

3) Applicant: TG CELE ID NO. 6910160484089

Association: ZAMUKUTHULA TAXI ASSOCIATION

Existing Licence Holder: NOT APPLICABLE 5)

ID NO. NOT APPLICABLE

Type of application: NEW OPERATING LICENCE 7)

Vehicle Type: MINIBUS TAXI 9)

Region: UGU-OGWINI 11)

2) Gazette Number: LGKZNG33-2022-NOV

4) Applicant Address: .O BOX 13491 PORT SHEPSTONE

Existing Licence Holder Address: NOT APPLICABLE 6)

8) Operating Licence Number: 1355841

1 X 9-16 (SEATED) + 0 (STANDING) 10)

12.1 2100HE2100HE00142971 - ASSISI TO PORT SHEPSTONE

> FROM ASSISI TAXI RANK, TURN LEFT ONTO ST FAITHS ROAD PROCEED ALONG ST FAITHS ROAD TOWARDS PORT SHEPSTONE, TURN RIGHT ONTO FROM ASSISI TAXI RANK, TURN LEFT ONTO ST FAITHS ROAD PROCEED ALONG ST FAITHS ROAD TOWARDS PORT SHEPSTONE, TURN RIGHT ONTO BOSTON DRIFT ROAD CROSS UMZIMKHULU RIVER, TURN LEFT TO KOIN UMZIMKHULU SUGAR MILL ROAD TOWARDS PORT SHEPSTONE TAXI AN BACK STOPPING POINTS: FROM ASSISI TAXI RANK MGOLOMI TURN LEFT ONTO ST FAITHS ROAD, PICKING UP AND DROPPING OF PASSENGERS IN THE FOLLOWING AREAS: ASSISI, MANGQUZUKA SCHOOL, KWAMAVUNGUZA, CHIEF ROAD, MPAKAMENI, KWA MCHUNU, VUSHABA, GREENSIDE ESILENGENI, MPONGWANE ZULU, STINI, SHESHISA, MAKHOWENI, TURN LEFT MASIDAWANE, LOUISIANA, THANELA, EBRIDGINI, ESIBHANANENI, EZIMBALINI, PORT SHEPSTONE, AN BACK ALTERNATIVE: ASSISI TAXI RANK TO PORT SHEPSTONE VIA MARBURGFROM ASSISI TAXI RANK, TURN LEFT ONTO ST FAITHS ROAD PROCEED ALONG WITH ST FAITHS ROAD TOWARDS PORT SHEPSTONE, TUR RIGHT ONTO BOSTON DRIFT ACROSS UMZIMKHULU RIVER TURN RIGHT TO JOIN UMZIMKHULU SIVER TURN RIGHT TO JOIN DEATH ARNING ROAD, PROCEED TOWARDS PORT SHEPSTONE, TURN LEFT PASS BYTE GARAGE, TAJ HOTEL, TURN LEFT ONTO PORT SHEPSTONE TAXI RANK AND BACK.STOPPING POINTS: FROM ASSISI TAXI RANK MGOLOMI TURN LEFT ONTO ST FAITHS ROAD, PICKING UP AND DROPPING OF PASSENGERS IN THE FOLLOWING A REAS: ASSISI, MANGQUZUKA SCHOOL, KWAMAVUNGUA, CHIEF ROAD, MPAKAMENI, KWA MCHUNU, VUSHABA, GREENSIDE ESILENGENI, MPONGWANE ZULU, STINI, SHESHISA, MAKHOWENI, TURN LEFT MASIDAWANE, LOUISIANA, THANELA, EBRIDGINI, EMSHININI, EMTHINI, PROTEA PARK, MARBURG (TAXI RANK), BYTE GARAGE, MBANGO VALLEY, TAJ HOTEL, PORT SHEPSTONE TAXI RANK AND BACK.



LGKZNG33-2022-NOV

REGION: ALL

1) Application Number: APP0146745

3) Applicant: NB MABHIDA ID NO. 7601011065081

Association: MOPHELA ESTON TAXI OWNERS ASSOCIATION

5) Existing Licence Holder: FA MABHIDA

ID NO. 6706055393082

7) Type of application: DECEASED TRANSFER

9) Vehicle Type: MINIBUS11) Region: DURBAN WEST

2) Gazette Number: LGKZNG33-2022-NOV

4) Applicant Address: P 728 GULUBE AREA MID ILLOVO 3750

6) Existing Licence Holder Address: GULUBE ARAE

GULUBE ARAE MID-ILLOVO 3750

8) Operating Licence Number: LGKZN1503000204

10) 1 X 15 (SEATED) + 0 (STANDING)

12.1 22068T2100H300050934 - MOPHELA TO RICHMOND

FROM APPROVED TAXI RANK AT ESTON (P21), INTO P24, TURN LEFT TO R624 TO RICHMOND, TURN RIGHT TO R56 RICHMOND AND IXOPO MAIN ROAD, TURN LEFT TO SHEPSTONE STREET TO TOWN, TURN RIGHT TO CHILLY STREET, RIGHT INTO NELSON STREET TO APPROVED TAXI RANK IN RICHMOND (CORNER OF CHILLY STREET AND NELSON STREET), DIRECT AND RETURN.

FROM APPROVED TAXI RANK IN RICHMOND (CORNER CHILLY STREET AND NELSON STREET), INTO NELSON STREET, INTO CHILLY STREET, LEFT INTO SHEPSTONE STREET, RIGHT INTO R56 RICHMOND AND IXOPO MAIN ROAD, INTO P24, PROCEED TO APPROVED TAXI RANK IN ESTON (P21), DIRECT AND RETURN.

12.2 22068T2100H300050936 - MOPHELA TO PIETERMARITZBURG.

FROM MOPHELA TO APPROVED TAXI RANK IN BERG STREET RANK NO. 2 – BELOW RETIEF STREET.

FROM APPROVED TAXI RANK IN MOPHELA WHICH IS SITUATED AT THE CORNER OF MEYIWA ROAD AND SANKOTSHE AND MOPHELA ROAD, INTO P430, INTO P385, WHICH BECOMES UITKOMST STREET, CROSS OVER TO VAN DE PLANK SQUARE (PICK UP PASSENGERS ONLY, NO OFF LOADING PASSENGERS), BACK ONTO R103 TOWARDS UMLAAS ROAD, TURN RIGHT INTO R603, TOWARDS UMLAAS ROAD AND JOIN N3, TURN LEFT INTO CHURCH STREET, OLD GREYTOWN ROAD (R33), TURN RIGHT INTO PASSENGERS, TURN LEFT INTO PICTERMARITZ STREET, TURN RIGHT INTO PICTERMARITZ STREET, STREET

FROM APPROVED TAXI RANK IN BERG STREET (RANK NO.2) TO APPROVED TAXI RANK IN MOPHELA.

FROM BERG STREET RANK (NO. 2), RIGHT INTO EAST STREET, WHICH BECOMES ECHO ROAD, INTO AND ALONG ORTHMANN ROAD, INTO AND ALONG N3, INTO P385 AND INTO P430 AND PROCEED TO APPROVED TAXI RANK IN MOPHELA (AT THE CORNER OF MEYIWA ROAD AND SANKONTSHE AND MOPHELA ROAD), DIRECT AND RETURN.

12.3 22068T22068T00050938 - ESTON TO MID ILLOVO.

FROM APPROVED TAXI RANK IN ESTON (P21), TURN INTO R603, MID ILLOVO, PROCEED TO TAXI RANK AT SPAR, PASS ISMONT JABULA STORE AND KWA MATHIKANI STORE, DIRECT AND RETURN

FROM APPROVED TAXI RANK IN MID ILLOVO, INTO R603, PROCEED TOWARDS APPROVED TAXI RANK IN ESTON (P21), DIRECT AND RETURN

12.4 22068T2209WC10050935 - ESTON TAXI RANK (P21) TO ISIPINGO

INBOUND

FROM APPROVED TAXI RANK AT ESTON (P21) INTO UMBUMBULU ROAD (R603), TURN LEFT AT FOLWENI OFF-RAMP AND INTO ISIPINGO, AT INTERSECTION OF ISIPINGO MAIN ROAD, TURN LEFT INTO ISIPINGO TAXI RANK, OPPOSITE ISIPINGO RAILWAY STATION, DIRECT AND RETURN

OUTBOUND

FROM APPROVED TAXI RANK IN ISIPINGO (OPPOSITE ISIPINGO RAILWAY STATION), TURN RIGHT INTO ISIPINGO INTERSECTION AND PROCEED TOWARDS UMBUMBULU ROAD (R603) AND PROCEED TO APPROVED TAXI RANK AT ESTON (P21), DIRECT AND RETURN.

12.5 2100H322068T00050937 - ESTON RANK (P21) TO MOPHELA.

OUTBOUND: FROM APPROVED TAXI RANK IN ESTON (P21), TURN RIGHT INTO (D72) MOPHELA ROAD, VIA NJOBOKAZI DRIVE, PROCEED TO MOPHELA TAXI RANK (P430).

ALTERNATIVELY, TURN RIGHT TO MEYIWA ROAD TO MCOYI AT MPUMALANGA TAXI RANK, DIRECT AND RETURN.

INBOUND: FROM APPROVED TAXI RANK IN MOPHELA (430), INTO MOPHELA ROAD VIA NJOBOKAZI, INTO P489, PROCEED TOWARDS TAXI RANK AT ESTON (P21).

2)

4)

6)



GAZETTE

LGKZNG33-2022-NOV

REGION: ALL

Application Number: APP0146766

3) Applicant: MM MATSHAYA ID NO. 7308015964083 Association: NOT AVAILABLE

Existing Licence Holder: NOT APPLICABLE

ID NO. NOT APPLICABLE

Type of application: NEW OPERATING LICENCE 7)

Vehicle Type: MINIBUS 9) Region: UMGUNGUNDLOVU 11)

5)

8) Operating Licence Number: NOTAVAILABLE

Existing Licence Holder Address: NOT APPLICABLE

Gazette Number: LGKZNG33-2022-NOV

1 X 15 (SEATED) + 0 (STANDING) 10)

Applicant Address:

101 ALEXANDER ROAD

PIETERMARITZBURG

12.1

IXZPRERC2892286 - SCHOLARS AND THEIR PERSONAL EFFECTS:

NO.560 TO OFF PLACE TO MOUNTAIN RISE PRIMARY SCHOOL
BY 6:10AM I START FROM NO.550 TO OFF PLACE PICK UP ELETHU GO TO NO.126 TO OFF PICK UP AKWANDE GO TP NO.20 GEOFF PICK UP NEO AND
NALEDI AFTER THAT I TURN RIGHT BY SIEMS NO.9 PICK UP AWANDE AND SANOTHA GO STRAIGHT TURN RIGHT BY DE WAAL GO UP TURN LEFT BY
TREL. AT THE ROBOTS TURN RIGHT BY ALEXANDRA ROAD GO UP ON THE ROBOTS TURN RIGHT BY KAREL PALMAN, GO DOWN TO JUNCTION WHITE
ROAD AND KAREL PALMAN TURN LEFT PASS GRANGE P. SCHOOL GO STRAIGHT UNDER THE BRIDGE GO TO ALOE RIDGE FLATS GATE NO.2 PICK UP
CEBOLENKOSI, BANELE, KHUPHUKANIU, SANELISWE, AFTER THAN TURN BY WHITE ROAD CROSS UNDER THE BRIDGE PASS GRANGE P. SCHOOL,
AFTER THE GRANGE P. SCHOOL TURN RIGHT KAREL PALMAN ON THE ROBOTS I CROSS THE ROBOTS AFTER THE ROBOTS TURN RIGHT BY HERNES
ROAD TURN LEFT BY PALMER ROAD PICK UP AT NO.26 MVELO GO TO NO.32 PICK UP ESETHU GO TO NO.56 PICK UP JUNIOR GO TO NO.60 PICK UP
LEHAKOE & SIPHOKUHLE GO TO NO.61 PICK UP KWENZOKUHLE, TURN BACK TO HERNES LEFT TO THE ROBOTS ON THE ROBOTS TURN RIGHT BY
ALEXANDRA ROAD GO DOWN PASS SOUTHGATE SPAR & GARAGE ON THE RIGHT GO STRAIGHT DOWN BY ALEXANDRA POAS GRANGE HE RIGHT GO STRAIGHT DOWN BY ALEXANDRA POAD PASS GIRLS HIGH
SCHOOL, GO DOWN ALEXANDRA PASS HARRY GWALA STADIUM ON THE LEFT ALEXANDRA POLICE STATION ON THE RIGHT GP DOWN BY
ALEXANDRA ROAD ON THE ROBOTS TURN LEFT BY COMMERCIAL ROAD, PASS PRINCE ALFRED ROAD GO STRAIGHT BY COMMERCIAL CROSS
BURGER STREET GO STRAIGHT CROSS LOOP STREET IN LONG MARKET TURN RIGHT GO DOWN PASS NEW RANK AFTER RANK CROSS BOSHOFF GO
DOWN BY LONG MARKET ON THE LEFT I DROP AT TWINKLE STAR J.P.S AFTER THAT I GO DOWN PASS RETIEF STREET GO DOWN TURN LEFT BY
MASUKWANA OR EAST STREET ON THE ROBOTS THERE IS A RANK ON THE LEFT HAND SIDE, ON THE RIGHT HAND SIDE IS M.L. SULTAN HIGH SCHOOL. AFTER
THAT CARRY ON PASS THE BRIDGE ON THE HIGHWAY N3 AFTER THE BRIDGE PASS THE ROBOTS AFTER THE ROBOT, I DROP OFF AT FOREST HILL P.
SCHOOL AFTER THAT I GO BACK HOME AND IN THE AFTER



LGKZNG33-2022-NOV

REGION: ALL

Application Number: APP0146771

Applicant: RM HLONGWANE 3) ID NO. 7211030971085
Association: NOT AVAILABLE

Existing Licence Holder: NOT APPLICABLE 5)

ID NO. NOT APPLICABLE

Type of application: NEW OPERATING LICENCE 7)

Vehicle Type: MINIBUS 9)

Region: UTHUKELA 11)

2) Gazette Number: LGKZNG33-2022-NOV

4) Applicant Address: O BOX 3114 **EMONDLO**

Existing Licence Holder Address: NOT APPLICABLE 6)

Operating Licence Number: NOTAVAILABLE 8)

1 X 15 (SEATED) + 0 (STANDING) 10)

KZPRERC2891747 - SCHOLARS AND THEIR PERSONAL EFFECTS:
NO.1738 EZIDULINI AREA MYUNYANE EMONDLO TO MONDLO SECONDARY SCHOOL.
FROM HOME, HOUSE NO.1738 EZIDULINI AREA MYUNYANE EMONDLO AT 06:30 IN THE MORNING ON THE SAME LOCAL ROAD I PICK UP 1 (ONE) CHILD AT HOUSE NO.1739 AND PROCEED TO PICK UP TWO (2) CHILDREN AT HOUSE NO.1740 AND THERE AFTER PICK UP ANOTHER (1) CHILD AT HOUSE NO.1734 AND I PROCEED TO PICK UP MOTHER (1) CHILD AT HOUSE NO.1735 THEN I TURN LEFT ON ANOTHER LOCAL ROAD TO PICK UP TWO (2) CHILDREN AT HOUSE NO.1761 AND TURN RIGHT PICK UP ONE (1) CHILD AT HOUSE NO.1802 AND TURN TO THE LOCAL ROAD TO PICK UP TWO (2) CHILDREN AT HOUSE NO.1761 AND TURN RIGHT PICK UP ONE (1) CHILD AT HOUSE NO.1802 AND TURN TO THE LOCAL ROAD THEN LEFT ON ANOTHER LOCAL ROAD AND RIGHT AT HOUSE NO.1712 AND I PICK UP ONE (1) CHILD AND TURN LEFT TO PICK UP ANOTHER ONE (1) CHILD AT HOUSE NO.1636 AND PROCEED TO ANOTHER LOCAL ROAD AND I PASS THE BRIDGE TO PICK ONE (1) NO.1204 AND PROCEED ON THE SAME ROAD TO PICK ONE (1) CHILD AT HOUSE NO.1306 AND AT HOUSE NO.1308 I PICK UP ONE (1) CHILD AND THEN TURN BACK ON THE SAME LOCAL ROAD AND TURN LEFT TO ANOTHER LOCAL ROAD AND TURN RIGHT TO ANOTHER RIGHT OF AN THE SCHOOL AND PARK OUTSIDE THE SCHOOL GATE NEXT TO THE SCHOOL PREMISES, EVERY AFTERNOON AT 14:00PM, THE KIDS LEAVE THE SCHOOL AND GET INTO THE CAR AND I PROCEED WITH DROPING THEM OFF AT THEIR RESPECTIVE HOMES IN ESSENCE I DO THE SAME PROCESS FROM THE MORNING THIS FROM SCHOOL TO HOME. 12.1



LGKZNG33-2022-NOV

REGION: ALL

Application Number: APP0146786

Applicant: NG MDLALOSE 3) ID NO. 7311050988082 Association: NOT AVAILABLE

Existing Licence Holder: NOT APPLICABLE 5)

ID NO. NOT APPLICABLE

Type of application: NEW OPERATING LICENCE 7)

Vehicle Type: OTHER 9)

Region: UTHUKELA 11)

2) Gazette Number: LGKZNG33-2022-NOV

4) **Applicant Address:** .O BOX 963 **EMONDLO**

Existing Licence Holder Address: NOT APPLICABLE 6)

Operating Licence Number: NOTAVAILABLE 8)

1 X 0 (SEATED) 10)

12.1

KZPRERC2891796 - SCHOLARS AND THEIR PERSONAL EFFECTS:
HOUSE NO.1670 OQWEQWE AREA TO QONDISANI PRIMARY SCHOOL
I DRIVE FROM MY HOME, HOUSE NO.1670 OQWEQWE AREA AT 06H00 IN THE MORNING TURN RIGHT AT MIYA I TAKE TWO (2) CHIDREN ON THE SAME
LOCAL ROAD I PICK UP ONE (1) CHILD AT HOUSE NO.1671 AND PROCEED TO PICK UP TWO (2) CHILDREN AT HOUSE NO.1672 AND PROCEED TO PICK
UP ONE (1) CHILD AT HOUSE NO.1673 THEN I TURN LEFT ON ANOTHER LOCAL ROAD TO PICK UP THREE (3) CHILDREN, I ALSO PROCEED TO
ANOTHER LOCAL ROAD AFTER PROCEEDING TO ANOTHER LOCAL ROAD I PASS THE BRIDGE THEN I TURN LEFT TO PICK UP TWO (2) CHILDREN THEN
I TURN LEFT TO PICK FOUR (4) CHILDREN, LASTLY I DRIVE TO THE MAIN ROAD AND DROP OFF ALL THE CHILDREN AT QONDISANI PRIMARY SCHOOL
GATE NEXT TO SCHOOL PREMISE, EVERY AFTERNOON AT 14H00PM THE KIDS LEAVE THE SCHOOL AND GET OFF AT THEIR PERSPECTIVE HOMES.



LGKZNG33-2022-NOV

REGION: ALL

1) Application Number: APP0146793

3) Applicant: NF DLOMO ID NO. 9609090497081

ID NO. 9609090497081 Association: ZWARTKOP TAXI ASSOCIATION

5) Existing Licence Holder: BH DLOMO

ID NO. 7105200333086

2) Gazette Number: LGKZNG33-2022-NOV

4) Applicant Address: P O BOX 2023 CUMBERWOOD PIETERMARITZBURB 3200

6) Existing Licence Holder Address:

P O BOX 96743 KWANXAMALALA PIETERMARITZBURG

3200

Type of application: DECEASED TRANSFER
 Operating Licence Number: LGKZN0403003234

9) Vehicle Type: MINIBUS 10) 1 X 15 (SEATED) + 0 (STANDING)

11) Region: UMGUNGUNDLOVU

12.1 2202GM238N1W00051170 - ZWARTKOP TAXI ASSOCIATION.

1.1 FROM GUBESHE TO RETIEF STREET TERMINAL.

INBOUND: FROM GUBESHE TERMINUS INTO AND ALONG P399 INTO ZM109, INTO MR139, INTO SWEETWATERS ROAD, INTO SWARTKOP ROAD, INTO MAYORS WALK (M80), INTO AND ALONG BERG STREET TO THE RANK AT THE CORNER OF RETIEF AND BERG STREET.

1.2 FROM RETIEF STREET TERMINAL TO GUBESHE

OUTBOUND: FROM RETIEF STREET TERMINAL INTO BERG STREET, LEFT INTO EAST STREET, LEFT INTO BOOM STREET, RIGHT INTO RETIEF STREET, LEFT INTO VICTORIA ROAD WHICH BECOMES WINSTON ROAD AND RIGHT INTO MAYORS WALK WHICH BECOMES SWARTKOP ROAD AND INTO SWEETWATERS ROAD (M80), INTO M139, INTO ZM109, INTO P399 AND PROCEED TO GUBESHE TERMINUS.

12.2 22068T22068T00051191 - HILTON COLLEGE TO PIETERMARITZBURG

FROM HILTON COLLEGE INTO MR139, INTO HILTON (QUARRY SHOPPING CENTRE), RETURN TO N3 INTERSECTION AND RIGHT INTO N3, INTO DUNCAN MCKENZIE, AND INTO HYSLOP ROAD, INTO COMMERCIAL ROAD AND LEFT INTO LONGMARKET STREET AND LEFT INTO FREEDOM SQUARE(NEW TAXI

FROM CITY TERMINAL (FREEDOM SQUARE), RIGHT INTO CHURCH STREET, LEFT INTO BOSHOFF STREET, INTO CHATTERTON ROAD, INTO THE N3, INTO HILTON (QUARRY SHOPPING CENTRE), RETURN TO HILTON AND PROCEED TO HILTON COLLEGE; AS PER THE FORWARD ROUTE IN REVERSE;

FROM CITY TERMINAL (FREEDOM SQUARE), RIGHT INTO CHURCH STREET, AND LEFT INTO N3, INTO HILTON (QUARRY SHOPPING CENTRE), RETURN TO HILTON AND PROCEED TO HILTON COLLEGE AS PER THE FORWARD ROUTE IN REVERSE.

12.3 22068822068T00051192 - ZAYEKA TO PIETERMARITZBURG

FROM ZAYEKA-BHEKIZIZWE SCHOOL (D1132), INTO AND ALONG P399 INTO ZM109, INTO MR139, INTO SWEETWATERS ROAD, INTO SWARTKOP ROAD, INTO MAYORS WALK (M80), INTO AND ALONG BERG STREET TO THE RANK AT THE CORNER OF RETIEF AND BERG STREET

FROM RETIEF STREET TERMINAL INTO BERG STREET, LEFT INTO EAST STREET, LEFT INTO BOOM STREET, RIGHT INTO RETIEF STREET, LEFT INTO VICTORIA ROAD WHICH BECOMES WINSTON ROAD AND RIGHT INTO MAYORS WALK WHICH BECOMES SWARTKOP ROAD AND INTO SWEETWATERS ROAD (M80), INTO M139, INTO ZM109, INTO P399 AND PROCEED TO ZAYEKA- BHEKIZIZWE SCHOOL (D1132).

12.4 22068T22068T00051193 - 4.1 FROM BHOBHONOMA (D1130) TO PIETERMARITZBURGH, RETIEF STREET TERMINAL.

INBOUND: FROM BHOBHONOMA, INTO AND ALONG P399 INTO ZM109, INTO MR139, INTO SWEETWATERS ROAD, INTO SWARTKOP ROAD, INTO MAYORS WALK (M80), INTO AND ALONG BERG STREET TO THE RANK AT THE CORNER OF RETIEF AND BERG STREET.

4.2 FROM RETIEF STREET TERMINAL TO BHOBHONOMA (D1130).

OUTBOUND: FROM RETIEF STREET TERMINAL INTO BERG STREET, LEFT INTO EAST STREET, LEFT INTO BOOM STREET, RIGHT INTO RETIEF STREET, LEFT INTO VICTORIA ROAD WHICH BECOMES WINSTON ROAD AND RIGHT INTO MAYORS WALK WHICH BECOMES SWARTKOP ROAD AND INTO SWEETWATERS ROAD (M80), INTO M139, INTO ZM109, INTO P399 AND PROCEED TO BHOBHONOMA.

12.5 22068T238N1W00051194 - 5.1 FROM EZIBONIVINI TO RETIEF STREET TERMINAL.

INBOUND: FROM EZIBONIVINI, INTO AND ALONG P399 INTO ZM109, INTO MR139, INTO SWEETWATERS ROAD, INTO SWARTKOP ROAD, INTO MAYORS WALK (M80), INTO AND ALONG BERG STREET TO THE RANK AT THE CORNER OF RETIEF AND BERG STREET.

5.2 FROM RETIEF STREET TERMINAL TO EZIBONIVINI (P142).

OUTBOUND: FROM RETIEF STREET TERMINAL INTO BERG STREET, LEFT INTO EAST STREET, LEFT INTO BOOM STREET, RIGHT INTO RETIEF STREET, LEFT INTO VICTORIA ROAD WHICH BECOMES WINSTON ROAD AND RIGHT INTO MAYORS WALK WHICH BECOMES SWARTKOP ROAD AND INTO SWEETWATERS ROAD (M80), INTO M139, INTO ZM109, INTO P399 AND PROCEED TO EZIBONIVINI.

12.6 22068T22068T00051197 - 6.1. FROM MBUTSHANA (A3683) TO HILTON HOTEL

INBOUND: FROM MBUTSHANA, INTO P139 AND PROCED TO HILTON HOTEL DIRECT.

6.2. FROM HILTON HOTEL TO MBUTSHANA (A3683).

OUTBOUND: FROM HILTON HOTEL, INTO P 139 AND PROCEED TO MBUTSHANA DIRECT.

12.7 2202GM22068T00051200 - 7.1. FROM GUBESHE TERMINUS TO SOMME STREET RANK (BELL TO HARVARD) KPH0003.

INBOUND: FROM GUBESHE TERMINUS, INTO MR139, INTO HILTON, INTO N3, INTO CAREL ORHTMANN ROAD, INTO DISTRICT ROAD, INTO WILSON ROAD, INTO ZEEDERBURGH ROAD WHICH BECOMES MAIN ROAD, INTO MORLING STREET AND PROCEED TO SOMME STREET RANK.

7.2. FROM SOMME STREET RANK TO GUBESHE.

OUTBOUND: FROM SOMME STREET RANK, INTO MAIN ROAD WHICH BECOMES ZEEDERBURGH, INTO WILSON ROAD, DISTRICT ROAD, INTO CAREL OHRTMANN ROAD, INTO P367 INTO M139 AND PROCEED TO GUBESHE TERMINUS.



LGKZNG33-2022-NOV REGION: ALL

12.8 22068T238N1W00051202 - MBUTSHANA TO RETIEF STREET (PIETERMARITZBURG)

FROM MBUTSHANA, INTO AND ALONG P399 INTO ZM109, INTO MR139, INTO SWEETWATERS ROAD, INTO SWARTKOP ROAD, INTO MAYORS WALK (M80), INTO AND ALONG BERG STREET TO THE RANK AT THE CORNER OF RETIEF AND BERG STREET.

OUTBOUND

FROM RETIEF STREET TERMINAL INTO BERG STREET, LEFT INTO EAST STREET, LEFT INTO BOOM STREET, RIGHT INTO RETIEF STREET, LEFT INTO VICTORIA ROAD WHICH BECOMES WINSTON ROAD AND RIGHT INTO MAYORS WALK WHICH BECOMES SWARTKOP ROAD AND INTO SWEETWATERS ROAD (M80), INTO M139, INTO ZM109, INTO P399 AND PROCEED TO MBUTSHANA.



LGKZNG33-2022-NOV

REGION: ALL

1) Application Number: APP0146795

3) Applicant: NF DLOMO ID NO. 9609090497081

ID NO. 9609090497081 Association: ZWARTKOP TAXI ASSOCIATION

5) Existing Licence Holder: BH DLOMO

ID NO. 7105200333086

2) Gazette Number: LGKZNG33-2022-NOV

4) Applicant Address: P O BOX 2023 CUMBERWOOD PIETERMARITZBURG 3201

6) Existing Licence Holder Address:

P O BOX 96743 KWANXAMALALA PIETERMARITZBURG

3200

7) Type of application: RENEWAL AND DECEASED TRANSFER 8) Operating Licence Number: LGKZN0403000290

9) Vehicle Type: MINIBUS 10) 1 X 15 (SEATED) + 0 (STANDING)

11) Region: UMGUNGUNDLOVU

12.1 2202GM238N1W00051170 - ZWARTKOP TAXI ASSOCIATION.

1.1 FROM GUBESHE TO RETIEF STREET TERMINAL.

INBOUND: FROM GUBESHE TERMINUS INTO AND ALONG P399 INTO ZM109, INTO MR139, INTO SWEETWATERS ROAD, INTO SWARTKOP ROAD, INTO MAYORS WALK (M80), INTO AND ALONG BERG STREET TO THE RANK AT THE CORNER OF RETIEF AND BERG STREET.

1.2 FROM RETIEF STREET TERMINAL TO GUBESHE

OUTBOUND: FROM RETIEF STREET TERMINAL INTO BERG STREET, LEFT INTO EAST STREET, LEFT INTO BOOM STREET, RIGHT INTO RETIEF STREET, LEFT INTO VICTORIA ROAD WHICH BECOMES WINSTON ROAD AND RIGHT INTO MAYORS WALK WHICH BECOMES SWARTKOP ROAD AND INTO SWEETWATERS ROAD (M80), INTO M139, INTO ZM109, INTO P399 AND PROCEED TO GUBESHE TERMINUS.

12.2 22068T22068T00051191 - HILTON COLLEGE TO PIETERMARITZBURG

FROM HILTON COLLEGE INTO MR139, INTO HILTON (QUARRY SHOPPING CENTRE), RETURN TO N3 INTERSECTION AND RIGHT INTO N3, INTO DUNCAN MCKENZIE, AND INTO HYSLOP ROAD, INTO COMMERCIAL ROAD AND LEFT INTO LONGMARKET STREET AND LEFT INTO FREEDOM SQUARE(NEW TAXI

FROM CITY TERMINAL (FREEDOM SQUARE), RIGHT INTO CHURCH STREET, LEFT INTO BOSHOFF STREET, INTO CHATTERTON ROAD, INTO THE N3, INTO HILTON (QUARRY SHOPPING CENTRE), RETURN TO HILTON AND PROCEED TO HILTON COLLEGE; AS PER THE FORWARD ROUTE IN REVERSE;

FROM CITY TERMINAL (FREEDOM SQUARE), RIGHT INTO CHURCH STREET, AND LEFT INTO N3, INTO HILTON (QUARRY SHOPPING CENTRE), RETURN TO HILTON AND PROCEED TO HILTON COLLEGE AS PER THE FORWARD ROUTE IN REVERSE.

12.3 22068822068T00051192 - ZAYEKA TO PIETERMARITZBURG

FROM ZAYEKA-BHEKIZIZWE SCHOOL (D1132), INTO AND ALONG P399 INTO ZM109, INTO MR139, INTO SWEETWATERS ROAD, INTO SWARTKOP ROAD, INTO MAYORS WALK (M80), INTO AND ALONG BERG STREET TO THE RANK AT THE CORNER OF RETIEF AND BERG STREET

FROM RETIEF STREET TERMINAL INTO BERG STREET, LEFT INTO EAST STREET, LEFT INTO BOOM STREET, RIGHT INTO RETIEF STREET, LEFT INTO VICTORIA ROAD WHICH BECOMES WINSTON ROAD AND RIGHT INTO MAYORS WALK WHICH BECOMES SWARTKOP ROAD AND INTO SWEETWATERS ROAD (M80), INTO M139, INTO ZM109, INTO P399 AND PROCEED TO ZAYEKA- BHEKIZIZWE SCHOOL (D1132).



7.2. FROM SOMME STREET RANK TO GUBESHE.

GAZETTE

LGKZNG33-2022-NOV

	THE PARTY OF THE P	Province of KwaZulu-	Natal		REGION: A	LL	
1)	Application Num	ber: APP0146796		2)	Gazette Number: LGKZNG33-2	022-NOV	
3)	Applicant: SD NZ ID NO. 58042205 Association: ZW		N	4)	Applicant Address: 39 PALMER RD RICHMOND CREST KWAZULU-NATAL 3212		
5)	Existing Licence ID NO. NOT APP	Holder: NOT APPLICABLE LICABLE		6)	Existing Licence Holder Addre NOT APPLICABLE	ss:	
7)	Type of applicati	on: NEW OPERATING LICEI	NCE	8)	Operating Licence Number: LK	NKZN0126345	
9)	Vehicle Type: MI	NIBUS TAXI		10)	1 X 9-16 (SEATED) + 0 (STAND	ING)	
11)	Region: UMGUN	GUNDLOVU					
12.1	2202GM238N1W0	2202GM238N1W00051170 - ZWARTKOP TAXI ASSOCIATION.					
1	1.1 FROM GUBES	THE TO RETIEF STREET TERMIN	NAL.				
	INBOUND: FROM GUBESHE TERMINUS INTO AND ALONG P399 INTO ZM109, INTO MR139, INTO SWEETWATERS ROAD, INTO SWARTKOP ROAD, INTO MAYORS WALK (M80), INTO AND ALONG BERG STREET TO THE RANK AT THE CORNER OF RETIEF AND BERG STREET.						
	1.2 FROM RETIEF	STREET TERMINAL TO GUBES	SHE				
	LEFT INTO VICTO	OUTBOUND: FROM RETIEF STREET TERMINAL INTO BERG STREET, LEFT INTO EAST STREET, LEFT INTO BOOM STREET, RIGHT INTO RETIEF STREET, LEFT INTO VICTORIA ROAD WHICH BECOMES WINSTON ROAD AND RIGHT INTO MAYORS WALK WHICH BECOMES SWARTKOP ROAD AND INTO SWEETWATERS ROAD (M80), INTO M139, INTO ZM109, INTO P399 AND PROCEED TO GUBESHE TERMINUS.					
12.2	22068T22068T000	051191 - HILTON COLLEGE TO F	PIETERMARITZBURG				
	FROM HILTON COLLEGE INTO MR139, INTO HILTON (QUARRY SHOPPING CENTRE), RETURN TO N3 INTERSECTION AND RIGHT INTO N3, INTO DUNCAN MCKENZIE, AND INTO HYSLOP ROAD, INTO COMMERCIAL ROAD AND LEFT INTO LONGMARKET STREET AND LEFT INTO FREEDOM SQUARE(NEW TAXI RANK).						
		FROM CITY TERMINAL (FREEDOM SQUARE), RIGHT INTO CHURCH STREET, LEFT INTO BOSHOFF STREET, INTO CHATTERTON ROAD, INTO THE N3, INTO HILTON (QUARRY SHOPPING CENTRE), RETURN TO HILTON AND PROCEED TO HILTON COLLEGE; AS PER THE FORWARD ROUTE IN REVERSE;					
	FROM CITY TERM RETURN TO HILT	FROM CITY TERMINAL (FREEDOM SQUARE), RIGHT INTO CHURCH STREET, AND LEFT INTO N3, INTO HILTON (QUARRY SHOPPING CENTRE), RETURN TO HILTON AND PROCEED TO HILTON COLLEGE AS PER THE FORWARD ROUTE IN REVERSE.					
12.3	22068822068T000	22068822068T00051192 - ZAYEKA TO PIETERMARITZBURG					
	FROM ZAYEKA-BHEKIZIZWE SCHOOL (D1132), INTO AND ALONG P399 INTO ZM109, INTO MR139, INTO SWEETWATERS ROAD, INTO SWARTKOP ROAD, INTO MAYORS WALK (M80), INTO AND ALONG BERG STREET TO THE RANK AT THE CORNER OF RETIEF AND BERG STREET						
	FROM RETIEF STREET TERMINAL INTO BERG STREET, LEFT INTO EAST STREET, LEFT INTO BOOM STREET, RIGHT INTO RETIEF STREET, LEFT INTO VICTORIA ROAD WHICH BECOMES WINSTON ROAD AND RIGHT INTO MAYORS WALK WHICH BECOMES SWARTKOP ROAD AND INTO SWEETWATERS ROAD (M80), INTO M139, INTO ZM109, INTO P399 AND PROCEED TO ZAYEKA- BHEKIZIZWE SCHOOL (D1132).						
12.4	22068T22068T00051193 - 4.1 FROM BHOBHONOMA (D1130) TO PIETERMARITZBURGH, RETIEF STREET TERMINAL.						
	INBOUND: FROM BHOBHONOMA, INTO AND ALONG P399 INTO ZM109, INTO MR139, INTO SWEETWATERS ROAD, INTO SWARTKOP ROAD, INTO MAYORS WALK (M80), INTO AND ALONG BERG STREET TO THE RANK AT THE CORNER OF RETIEF AND BERG STREET.						
	4.2 FROM RETIEF STREET TERMINAL TO BHOBHONOMA (D1130).						
	OUTBOUND: FROM RETIEF STREET TERMINAL INTO BERG STREET, LEFT INTO EAST STREET, LEFT INTO BOOM STREET, RIGHT INTO RETIEF STREET, LEFT INTO VICTORIA ROAD WHICH BECOMES WINSTON ROAD AND RIGHT INTO MAYORS WALK WHICH BECOMES SWARTKOP ROAD AND INTO SWEETWATERS ROAD (M80), INTO M139, INTO ZM109, INTO P399 AND PROCEED TO BHOBHONOMA.						
12.5	22068T238N1W00051194 - 5.1 FROM EZIBONIVINI TO RETIEF STREET TERMINAL.						
	INBOUND: FROM EZIBONIVINI, INTO AND ALONG P399 INTO ZM109, INTO MR139, INTO SWEETWATERS ROAD, INTO SWARTKOP ROAD, INTO MAYORS WALK (M80), INTO AND ALONG BERG STREET TO THE RANK AT THE CORNER OF RETIEF AND BERG STREET.						
	5.2 FROM RETIEF STREET TERMINAL TO EZIBONIVINI (P142).						
	OUTBOUND: FROM RETIEF STREET TERMINAL INTO BERG STREET, LEFT INTO EAST STREET, LEFT INTO BOOM STREET, RIGHT INTO RETIEF STREET LEFT INTO VICTORIA ROAD WHICH BECOMES WINSTON ROAD AND RIGHT INTO MAYORS WALK WHICH BECOMES SWARTKOP ROAD AND INTO SWEETWATERS ROAD (M80), INTO M139, INTO ZM109, INTO P399 AND PROCEED TO EZIBONIVINI.						
12.6	22068T22068T00051197 - 6.1. FROM MBUTSHANA (A3683) TO HILTON HOTEL.						
	INBOUND: FROM MBUTSHANA, INTO P139 AND PROCED TO HILTON HOTEL DIRECT.						
	6.2. FROM HILTON HOTEL TO MBUTSHANA (A3683).						
	OUTBOUND: FRO	OM HILTON HOTEL, INTO P 139	AND PROCEED TO MBUTSHA	NA DIRE	CT.		
12.7	2202GM22068T00	0051200 - 7.1. FROM GUBESHE	TERMINUS TO SOMME STREE	ET RANK	(BELL TO HARVARD) KPH0003.		
					AREL ORHTMANN ROAD, INTO DISTF TREET AND PROCEED TO SOMME S		

OUTBOUND: FROM SOMME STREET RANK, INTO MAIN ROAD WHICH BECOMES ZEEDERBURGH, INTO WILSON ROAD, DISTRICT ROAD, INTO CAREL OHRTMANN ROAD, INTO P367 INTO M139 AND PROCEED TO GUBESHE TERMINUS.



LGKZNG33-2022-NOV

REGION: ALL

12.8 22068T238N1W00051202 - MBUTSHANA TO RETIEF STREET (PIETERMARITZBURG)

FROM MBUTSHANA, INTO AND ALONG P399 INTO ZM109, INTO MR139, INTO SWEETWATERS ROAD, INTO SWARTKOP ROAD, INTO MAYORS WALK (M80), INTO AND ALONG BERG STREET TO THE RANK AT THE CORNER OF RETIEF AND BERG STREET.

OUTBOUND

FROM RETIEF STREET TERMINAL INTO BERG STREET, LEFT INTO EAST STREET, LEFT INTO BOOM STREET, RIGHT INTO RETIEF STREET, LEFT INTO VICTORIA ROAD WHICH BECOMES WINSTON ROAD AND RIGHT INTO MAYORS WALK WHICH BECOMES SWARTKOP ROAD AND INTO SWEETWATERS ROAD (M80), INTO M139, INTO ZM109, INTO P399 AND PROCEED TO MBUTSHANA.



LGKZNG33-2022-NOV

REGION: ALL

Gazette Number: LGKZNG33-2022-NOV

Application Number: APP0146801 1)

3) Applicant: JP MNYANDU

ID NO. 5004140267086 Association: INANDA TAXI OWNERS ASSOCIATION

Existing Licence Holder: BH MNYANDU 5)

ID NO. 5108185505084

Applicant Address:

200 STELLA RD HILLARY

DURBAN 4094

Existing Licence Holder Address: 200 STELLA ROAD 6)

HILLARY **DURBAN** 4094

Operating Licence Number: LGKZN1403001879 8)

1 X 15 (SEATED) + 0 (STANDING) 10)

Vehicle Type: MINIBUS 9)

Region: GREATER NORTH 11)

7)

2206OA2206LS00049212 - 1.5 EMTSHEBHENI TO DURBAN VIA CONGO INANDA: 12.1 CONGO TO DURBAN

CONGO TO DORBAIN
FROM THE STARTING POINT AT EMSTHEBHENI TAXI RANK ON M25/MR93, ALONG MR93 AROUND THE CIRCLE, TURNING RIGHT INTO M27, ALONG M27,
TURNING RIGHT INTO UN-NAMED ROAD AND PROCEED TO CONGO AND RETURN ALONG THE SAME ROUTE TURNING LEFT INTO M27, ALONG M27,
TURN LEFT INTO MR93, ALONG MR93, INTO KWAMASHU HIGHWAY (M25), INTO NORTH COAST ROAD (R12), INTO UMGENI ROAD, (INTO SOLDIER'S WAY AND PROCEED TO SOLDIER'S WAY TAXI RANK), OR (RIGHT INTO LÈOPÓLD STREET, RIGHT INTO WARWIĆK AVENUE, INTO CENTENARY ROAD, AND

2)

4)

PROCEED TO CENTENARY ROAD TAXI RANK). ALTERNATIVELY

Type of application: DECEASED TRANSFER

UMGENI ROAD.-(LEFT INTO ARGYLE ROAD. RIGHT INTO BRICKHILL ROAD. INTO POINT ROAD. RIGHT INTO BAY TERRACE. RIGHT INTO STANGER UMGEN HOAD, (LEFT INTO ARGYLE HOAD, HIGHT INTO SHICKHILL HOAD, INTO POINT HOAD, HIGHT INTO BAY TEMHACE, HIGHT INTO STANGEH STREET, LEFT INTO ORDNANCE ROAD, LEFT INTO SOLDIER'S WAY, RIGHT INTO QUEEN STREET, RIGHT INTO FIELD STREET AND PROCEED TO SOLDIER'S WAY TAXI RANK). SOLDIER'S WAY, RIGHT INTO QUEEN STREET, INTO RUSSEL STREET, LEFT INTO LEOPOLD STREET, RIGHT INTO WARWICK AVENUE, INTO CENTENARY ROAD AND PROCEED TO CENTENARY ROAD TAXI RANK. SOLDIER'S WAY, RIGHT INTO PINE STREET, INTO RUSSEL STREET, LEFT INTO LEOPOLD SREET, RIGHT INTO WARWICK AVENUE, INTO CENTENARY ROAD AND PROCEED TO CENTENARY ROAD TAXI RANK. RIGHT INTO LEOPOLD STREET, RIGHT INTO WARWICK AVENUE, RIGHT INTO ALICE STREET, RIGHT INTO SOLDIER'S WAY AND PROCEED TO SOLDIER'S WAY TAXI RANK.

2206OA21004R00049215 - EMTSHEBHENI TO DURBAN VIA NAMIBIA (INANDA): 12.2

NAMIBIA TO DURBAN

NAMIBIA TO DURBAN
FROM THE STARTING POINT AT EMTSHEBHENI TAXI RANK ON M25/MR93, ALONG MR93 AROUND THE CIRCLE, PROCEED STRAIGHT PASSING INANDA
POLICE STATION, ALONG NEWLANDS EXPRESS WAY, TURNING INTO F16 TREE ROAD, ALONG F16 TREE ROAD, TURNING LEFT INTO AN UN-NAMED
ROAD TO NAMIBIA, CONTINUE ALONG AN UN-NAMED ROAD, TURN RIGHT INTO F16 TREE ROAD, RIGHT INTO NEWLANDS EXPRESS WAY, ALONG
NEWLANDS EXPRESS WAY, INTO MR93, ALONG MR93, INTO KWAMASHU HIGHWAY (M25), ALONG M25, TURN RIGHT INTO N2, ALONG N2, LEFT INTO
M21 OFF-RAMP, CONTINUE ALONG THE OFF-RAMP TO THE INTERSECTION WITH M19 (UMGENI ROAD), LEFT INTO M19, INTO UMGENI ROAD (R102),
ALONG UMGENI ROAD AND CONTINUE AS PER (1.4) OR (1.5) ABOVE.

12.3

2206OA21004R00049216 - INANDA TO DURBAN
INANDA GLEBE/ NAMIBIA/ MASTEBHINI/ NONHLANHLA'S PLACE FROM EMTSHEBHENI TAXI RANK ON M25/MR93, ALONG THE M25, PASSING THE
TRAFFIC CIRCLE, INTO NEWLANDS EXPRESS WAY (P138), PASSING INANDA POLICE STATION-(INTO EMASTEBHISINI OR TURN LEFT INTO BHEKUZULU
DRIVE, ALONG BHEKUZULU DRIVE, TURN LEFT INTO A ROAD LEADING TO NAMIBIA AND RETURN TURNING TO BHEKUZULU DRIVE OR DRIVE OR TURNING LEFT
INTO ITHENDE DRIVE PASSING THE FIRST LEFT, TURNING LEFT JUST BEFORE ETHEMBENI BUTCHERY, ALONG THIS ROAD UNTIL THE T-JUNCTION WITH BHEKUZULU DRIVE, TURN LEFT INTO BHEKUZULU DRIVE, RIGHT INTO P138 AND PROCEED TO TAXI RANK IN EMTSHEBHENI ON M25/MR93.

12.4 2206OA21004R00049217 - EMTSHEBHENI TO UMHLANGA ROCKS

FROM EMTSHEBHENI TAXI RANK ON M25/MR93, ALONG MR93, INTO KWAMASHU HIGHWAY (M25), ALONG THE M25, LEFT INTO THE N2, ALONG THE N2, LEFT INTO AN OFF-RAMP TO THE M41, RIGHT INTO THE M41, ALONG THE M41, LEFT INTO AN OFF-RAMP TO UMHLANGA ROCKS DRIVE, LEFT INTO UMHLANGA ROCKS DRIVE, INTO LIGHTHOUSE ROAD, LEFT INTO TANAGER WAY TO AN APPROVED TAXI RANK ON TANAGER WAY.

125 22060A21004B00049218 - INANDA TO DUBBAN

22060A21004H00049218 - INANDA TO DUHBAN: VIA SPHAGHETTI JUNCTION.
INTO MR93, ALONG MR93, INTO KWAMASHU HIGHWAY (M25), ALONG M25 TURN RIGHT INTO THE N2, ALONG THE N2, LEFT INTO THE N3 ON RAMP,
ALONG THE N3, INTO OLD DUTCH ROAD ? (LEFT INTO CENTENARY ROAD AND PROCEED TO CENTENARY ROAD TAXI RANK) OR (INTO ALICE STREET,
RIGHT INTO SOLDIERS WAY AND PROCEED TO SOLDIERS WAY TAXI RANK AND RETURN AS FOLLOWS:
RETURN ROUTES:

4.1. FROM CENTENARY ROAD TAXI RANK RETURN TO WESTERN FREEWAY, M3 AND RETURN TO STARTING POINT ALONG THE SAME ROUTE IN

REVERSE.
4.2. FROM SOLDIERS WAY TAXI RANK INTO PINE STREET AND PROCEED TO THE WESTERN FREEWAY (N3) AND RETURN TO THE STARTING POINT AS

THE AND THE ABOVE STARTING POINTS TO DURBAN : VIA NORTH COAST ROAD:
INTO MR93, ALONG THE MR93, INTO KWAMASHU HIGHWAY (M25), ALONG M25, INTO NORTH COAST ROAD, INTO UMGENI ROAD AND CONTINUE AS

PER(1.4) OR (1.5) ABOVE.

12.6 2206OA21004R00049219 - EMTSHEBHENI TO DURBAN

22060/21004R00049219 - EM15HEBHENI TO DURBAN.
FROM EMTSHEBHENI TAXI RANK ON M25/MR93, ALONG MR93, INTO KWAMASHU HIGHWAY (M25), ALONG THE M25, LEFT INTO THE N2, ALONG THE N2, LEFT INTO AN OFF-RAMP TO THE M41, RIGHT INTO THE M41, ALONG THE M41, LEFT INTO AN OFF-RAMP TO UMHLANGA ROCKS DRIVE, LEFT INTO UMHLANGA ROCKS DRIVE, INTO LIGHTHOUSE ROAD, LEFT INTO TANAGER WAY TO THE APPROVED TAXI RANK IN TANAGER WAY. RETURN ROUTE:

TIMELONIN TIGHT.

UMHLANGA ROCKS TO EMTSHEBHENI

FROM AN APPROVED TAXI RANK IN TANAGER WAY, ALONG TANAGER WAY, RIGHT INTO LAGOON DRIVE, RIGHT INTO LIGHTHOUSE ROAD, INTO UMHLANGA ROCKS DRIVE,

ALTERNATE 1

ALLERNALE THE ON-RAMP TO THE M41, ALONG THE M41, LEFT INTO THE N2, ALONG THE N2, LEFT INTO THE OFF-RAMP TO KWAMASHU HIGHWAY (M25), RIGHT INTO KWAMASHU HIGHWAY, ALONG M25, INTO MR93, AND PROCEED TO EMTSHEBHENI TAXI RANK ON M25/MR93. ALTERNATE 2

MILLINGIE 2 UMHLANGA ROCKS DRIVE, RIGHT INTO BLACKBURN ROAD, RIGHT INTO NORTH COAST ROAD, INTO KWAMASHU HIGHWAY (M25), ALONG THE M25, INTO MR93 AND PROCEED TO EMTSHEBHENI TAXI RANK ON M25/MR93.

RESTRICTION NO SETTING DOWN OF PASSENGERS ON UMHLANGA ROCKS DRIVE AND BLACKBURN ROAD ON RETURN LEG, PASSENGERS TO BE DROPPED OFF ONLY ON FORWARD LEG.

12.7 2206OA21004R00049220 - PUTCO DEPORT TO DURBAN VIA MSHAYAZAFE.

FROM EMTSHEBHENI TAXI RANK ON M25/MR93, ALONG M25, TURN RIGHT INTO KWAMSHAYAZAFE (OLD CASSIM STORE), PROCEED ALONG THAT ROAD, TURNING RIGHT BEFORE DEPART, PROCEED ALONG THE NARROW ROAD AND RETURN TURNING RIGHT INTO M25 AND PROCEED AS IN (1.4) OR (1.5) ABOVE.



LGKZNG33-2022-NOV

REGION: ALL

2206OA21004R00049221 - PUTCO DEPOT TO DURBAN
PUTCO DEPORT/SPORTS GROUND/SAWOTIFROM: EMTSHEBHENI TAXI RANK ON M25/MR93, ALONG M25, PASSING SHEMBE
MEMEORIAL/KWAMAWULA, TURN LEFT INTO A ROAD OPPOSITE THE ROAD LEADING TO THE OLD PUTCO DEPORT, ALONG THIS ROAD TURNING LEFT
JUST AFTER THE SPORTS GROUND, CONTINEU PASSING KWASAWOTI, AT THE T-JUNCTION TURN RIGHT PROCEEDING UNTIL THE T-JUNCTION
WHICH BECOMES WESTHAM DRIVE, TURN RIGHT PASSING THE SPORTS GROUND, TURN LEFT INTO M25. 12.8 12.9 22060A22060A00049240 - CHARTER SERVICE FROM INANDA TO POINTS WITHIN PROVINCE OF KZN ONLY, NO PICKING UP OR SETTING DOWN OF PASSENGERS EN ROUTE. 2206RP21004R00049209 - AMATIKWE TO DURBAN 12.10 2206HP21004400049209 - AMATIKWE TO DORBAN
FROM EMTSHEBHENI TAXI RANK ON MR25/MR93, ALONG MR93, AROUND THE CIRCLE, PROCEED TURNING RIGHT INTO M27, AND PROCEED TO
AMATIKWE(SS), AND RETURN ALONG M27, TURN LEFT INTO MR93, ALONG MR93, INTO KWAMASHU HIGHWAY(M25), ALONG M25, RIGHT INTO N2,
ALONG N2, LEFT INTO INANDA ROAD (M21) OFF-RAMP, LEFT INT INTO INANDA ROAD, ALONG INANDA ROAD, INTO SEA COW LAKE ROAD, RIGHT INTO
NORTH COAST ROAD, INTO UMGENI ROAD. 2206OA21004R00049210 - NYONI THWELENYE TO DURBAN 12.11 FROM EMTSHEBHENI TAXI RANK ON MR25/MR93, AROUND THE CIRCLE, TURNING RIGHT INTO M27, ALONG M27, PASSING HLOLOHOLO AND PROCEED ALONG ALONG ROAD TO NYONI THWELENYE, AND RETURN TO M27, ALONG M27, LEFT INTO MR93, ALONG MR93, INTO MR936, INTO KWAMASHU HIGHWAY(M25), ALONG M25, RIGHT INTO THE N2, LEFT INTO INANDA ROAD(M21) OFF-RAMP, LEFT INTO INANDA ROAD, ALONG INANDA ROAD, INTO SEA COW LAKE ROAD, RIGHT INTO NORTH COAST ROAD, INTO UMGENI ROAD AND CONTINUE AS PER (1.4) OR (1.5) BELOW. 2206OA21004R00049213 - EMSTHEBHENI TO DURBAN VIA EMACHOBENI (INANDA) / GWALA'S HOUSE 12.12 FROM THE STARTING POINT AT EMSTHABHENI TAXI RANK ON M25/MR93, ALONG MR93, AROUND THE CIRCLE, PROCEED STRAIGHT PASSING INANDA POLICE STATION, ALONG NEWLANDS EXPRESS WAY (D138), ALONG NEWLANDS EXPRESS WAY, TURNING LEFT INTO DALMENY ROAD, CONTINUE PASSING (ETHEMBENI) STORE TO EMEPHENI. ALONG DALMENNY ROAD, TURNING LEFT INTO NEWLANDS EXPRESS WAY, PROCEED ALONG NEWLANDS EXPRESS WAY TO GWALA'S HOUSE AND RETURN ALONG NEWLANDS EXPRESS WAY, INTO MR93, ALONG MR93, INTO KWAMASHU HIGHWAY (M25), ALONG M25, RIGHT INTO N2, ALONG N2, LEFT INTO M25 OFF-RAMP, (LEFT INTO M21 (INANDA ROAD), ALONG M21, INTO SEA COW LAKE ROAD, RIGHT INTO NORTH COAST ROAD, RIGHT INTO NORTH COAST ROAD OR PROCEED ALONG THE OFF-RAMP, TURN LEFT INTO M19 (UMGENI ROAD) INTO UMGENI ROAD (R102), ALONG UMGENI ROAD, AND CONTINUE AS PER (1.4) OR (1.5). 2206OA21004R00049214 - NGONGWENI TO DURBAN 12.13 FROM THE TAXI RANK AT EMSTHEBHENI ON M25/MR93, ALONG MR93 PASSING THE TRAFFIC CIRCLE INTO NEWLANDA EXPRESS WAY (P138), ALONG P138, TURING RIGHT AFTER PASSING EMASTEBHENI, CONTINUE ALONG THE ROADP138, TURNING RIGHT AFTER PASSING EMASTEBHISINI, CONTINUE ALONG THE ROAD TURNING RIGHT INTO OLD MACHOBENI ROAD, TURN LEFT NEAR THE OLD POST OFFICE BUILDING AND CONTINUE PASSING ZIMELENI STORE CONTINUE PASSING VUSUKUKHANYA PRIMARY SCHOOL. AT THE T-JUNCTION WITH M27 AND PROCEED UNTIL THE T-JUNCTION WITH M27 AND PROCEED TO EMTSHEBHENI TAXI RANK ON M25/MR93. 2206LS2206OA00049231 - RETURN ROUTES: DURBAN TO INANDA (EMTSHEBHENI TAXI BANK) 12.14 3.1. FROM SOLDIERS WAY TAXI RANK, RIGHT INTO FIELD STREET, INTO ALBERT STREET, INTO UMGENI ROAD (R102) INTO NORTH COAST ROAD, INTO KWAMASHU HIGHWAY (M25), INTO MR93 AND PROCEED TO EMTSHEBHENI TAXI RANK AND TO ANY OF THE STARTING POINTS MENTIONED IN THE FORWARD JOURNEY. 3.2. RIGHT INTO FIELD STREET, LEFT INTO LEOPOLD STREET, INTO CANNONGATE ROAD INTO THE N3, ALONG THE N3 (WEST BOUND), INTO THE N2, ALONG THE N2, LEFT INTO KWAMASHU HIGHWAY (M25), ALONG THE M25AND PROCEED AS IN (1.4.) ABOVE IN REVERSE TO THE STARTING POINT. 2206LS2206OA00049232 - FROM CENTENARY ROAD TAXI RANK. 12.15 RIGHT INTO MARKET ROAD, LEFT INTO ALICE STREET, LEFT INTO ALBERT STREET INTO UMGENI ROAD, INTO NORTH COAST ROAD, INTO KWAMASHU HIGHWAY (M25) INTO M93, PROCEED TO EMTSHEBHENI TAXI RANK AND TO ANY OF THE STARTING POINTS MENTIONED ON THE FORWARD JOURNE' IN REVERSE. RIGHT INTO MARKET ROAD, ALONG MARKET ROAD, RIGHT INTO LEOPOLD STREET, INTO CANONGATE ROAD, INTO THE N3 ALONG THE N3 (WEST BOUND), INTO THE N2 ALONG THE N2, LEFT INTO KWAMASHU HIGHWAY (M25), ALONG THE M25 AND PROCEED A IN (1.5) ABOVE IN REVERSE TO THE STARTING. 2206O52206LS00049239 - CENTENARY TO SOLDIERS WAY FROM ANY OF THE ABOVE STARTING POINTS TO DURBAN:VIA NORTH COAST ROAD:INTO MR93,ALONG THE MR93, INTO KWAMASUH HIGHWAY (M25) ALONG M25,INTO NORTH COAST ROAD, INTO UMGENI ROAD AND CONTINUE AS PER (1.4)OR(1.5). 12.16 2206OA21004R00049208 - 1. MTSEBHENI TO DURBAN VIA EKUKHANYENI. 12.17 1.1 EKUKHANYENI TO DURBAN 1.1 ERUKHANYENI TO DUNBAN
FROM EMTSHEBHENI TAXI RANK(DESPATCHING POINT)ONM25/MR93, ALONG MR93, AROUND THA CIRCLE, PROCEED AND TURNING RIGHT INTO M27,
ALONG M27 AND PROCEED INTO EKUKHANYENI, RETURN ALONG M27, TURNING LEFT INTO MR93, ALONG MR93, INTO KWAMASHU HIGHWAY(M25),
ALONG M25, RIGHT INTO N2, ALONG THE N2, TURNING LEFT AT THE OFF-RAMP TO M21(INANDA ROAD), LEFT INTO INANDA ROAD, INTO SEA COW
LAKE ROAD, RIGHT INTO NORTH COAST ROAD, INTO UMGENI ROAD AND CONTINUE AS PER(1.4) OR (1.5)BELOW, PICKING UP AND DROPPING OFF EN 12.18 2206OA2206LS00049211 - 1.4 MTSHEBHENI TO DURBAN VIA NGOQOKAZI. NGOQOKAZI TO DURBAN.

FROM THE STARTING POINT AT EMTSHEBHENI TAXI RANK ON MR25/MR93,ALONG MR93 AROUND THE CIRCLE, TURNING RIGHT INTO M27, ALONG M27, LEFT INTO MR93/M25, ALONG M25, INTO KWA-MASHU HIGHWAY(M25), TURN RIGHT INTO M2, ALONG THE N2, TURN LEFT INTO THE M21 (INANDA ROAD)OFF-RAMP, LEFT INTO M21, INTO SEA COW LAKE ROAD, RIGHT INTO NORTH COAST ROAD, INTO SOLDIER'S WAY AND PROCEED TO SOLDIER'S WAY TAXI RANK, OR RIGHT INTO LEOPOLD STREET, RIGHT INTO WARWICK AVENUE, INTO CENTENARY ROAD AND PROCEED TO CENTENARY ROAD



LGKZNG33-2022-NOV

REGION: ALL

Gazette Number: LGKZNG33-2022-NOV

Application Number: APP0146803 1)

3) Applicant: JP MNYANDU

ID NO. 5004140267086 Association: INANDA TAXI OWNERS ASSOCIATION

Existing Licence Holder: BH MNYANDU 5)

ID NO. 5108185505084

Existing Licence Holder Address: 200 STELLA ROAD 6)

2)

4)

HILLARY **DURBAN** 4094

Applicant Address:

200 STELLA RD HILLARY **DURBAN** 4094

Type of application: DECEASED TRANSFER Operating Licence Number: LGKZN1403001880 7) 8)

Vehicle Type: MINIBUS 1 X 15 (SEATED) + 0 (STANDING) 10)

Region: GREATER NORTH 11)

9)

2206OA2206LS00049212 - 1.5 EMTSHEBHENI TO DURBAN VIA CONGO INANDA: 12.1 CONGO TO DURBAN

CONGO TO DORBAIN
FROM THE STARTING POINT AT EMSTHEBHENI TAXI RANK ON M25/MR93, ALONG MR93 AROUND THE CIRCLE, TURNING RIGHT INTO M27, ALONG M27,
TURNING RIGHT INTO UN-NAMED ROAD AND PROCEED TO CONGO AND RETURN ALONG THE SAME ROUTE TURNING LEFT INTO M27, ALONG M27,
TURN LEFT INTO MR93, ALONG MR93, INTO KWAMASHU HIGHWAY (M25), INTO NORTH COAST ROAD (R12), INTO UMGENI ROAD, (INTO SOLDIER'S WAY AND PROCEED TO SOLDIER'S WAY TAXI RANK), OR (RIGHT INTO LÈOPÓLD STREET, RIGHT INTO WARWIĆK AVENUE, INTO CENTENARY ROAD, AND PROCEED TO CENTENARY ROAD TAXI RANK). ALTERNATIVELY

UMGENI ROAD, (LEFT INTO ARGYLE ROAD, RIGHT INTO BRICKHILL ROAD, INTO POINT ROAD, RIGHT INTO BAY TERRACE, RIGHT INTO STANGER UMGEN HOAD, (LEFT INTO ARGYLE HOAD, HIGHT INTO SHICKHILL HOAD, INTO POINT HOAD, HIGHT INTO BAY TEMHACE, HIGHT INTO STANGEH STREET, LEFT INTO ORDNANCE ROAD, LEFT INTO SOLDIER'S WAY, RIGHT INTO QUEEN STREET, RIGHT INTO FIELD STREET AND PROCEED TO SOLDIER'S WAY TAXI RANK). SOLDIER'S WAY, RIGHT INTO QUEEN STREET, INTO RUSSEL STREET, LEFT INTO LEOPOLD STREET, RIGHT INTO WARWICK AVENUE, INTO CENTENARY ROAD AND PROCEED TO CENTENARY ROAD TAXI RANK. SOLDIER'S WAY, RIGHT INTO PINE STREET, INTO RUSSEL STREET, LEFT INTO LEOPOLD SREET, RIGHT INTO WARWICK AVENUE, INTO CENTENARY ROAD AND PROCEED TO CENTENARY ROAD TAXI RANK. RIGHT INTO LEOPOLD STREET, RIGHT INTO WARWICK AVENUE, RIGHT INTO ALICE STREET, RIGHT INTO SOLDIER'S WAY AND PROCEED TO SOLDIER'S WAY TAXI RANK.

12.2 2206OA21004R00049215 - EMTSHEBHENI TO DURBAN VIA NAMIBIA (INANDA):

NAMIBIA TO DURBAN NAMIBIA TO DURBAN
FROM THE STARTING POINT AT EMTSHEBHENI TAXI RANK ON M25/MR93, ALONG MR93 AROUND THE CIRCLE, PROCEED STRAIGHT PASSING INANDA
POLICE STATION, ALONG NEWLANDS EXPRESS WAY, TURNING INTO F16 TREE ROAD, ALONG F16 TREE ROAD, TURNING LEFT INTO AN UN-NAMED
ROAD TO NAMIBIA, CONTINUE ALONG AN UN-NAMED ROAD, TURN RIGHT INTO F16 TREE ROAD, RIGHT INTO NEWLANDS EXPRESS WAY, ALONG
NEWLANDS EXPRESS WAY, INTO MR93, ALONG MR93, INTO KWAMASHU HIGHWAY (M25), ALONG M25, TURN RIGHT INTO N2, ALONG N2, LEFT INTO
M21 OFF-RAMP, CONTINUE ALONG THE OFF-RAMP TO THE INTERSECTION WITH M19 (UMGENI ROAD), LEFT INTO M19, INTO UMGENI ROAD (R102),
ALONG UMGENI ROAD AND CONTINUE AS PER (1.4) OR (1.5) ABOVE.

12.3

2206OA21004R00049216 - INANDA TO DURBAN
INANDA GLEBE/ NAMIBIA/ MASTEBHINI/ NONHLANHLA'S PLACE FROM EMTSHEBHENI TAXI RANK ON M25/MR93, ALONG THE M25, PASSING THE
TRAFFIC CIRCLE, INTO NEWLANDS EXPRESS WAY (P138), PASSING INANDA POLICE STATION-(INTO EMASTEBHISINI OR TURN LEFT INTO BHEKUZULU
DRIVE, ALONG BHEKUZULU DRIVE, TURN LEFT INTO A ROAD LEADING TO NAMIBIA AND RETURN TURNING TO BHEKUZULU DRIVE OR DRIVE OR TURNING LEFT
INTO ITHENDE DRIVE PASSING THE FIRST LEFT, TURNING LEFT JUST BEFORE ETHEMBENI BUTCHERY, ALONG THIS ROAD UNTIL THE T-JUNCTION WITH BHEKUZULU DRIVE, TURN LEFT INTO BHEKUZULU DRIVE, RIGHT INTO P138 AND PROCEED TO TAXI RANK IN EMTSHEBHENI ON M25/MR93.

12.4 2206OA21004R00049217 - EMTSHEBHENI TO UMHLANGA ROCKS

FROM EMTSHEBHENI TAXI RANK ON M25/MR93, ALONG MR93, INTO KWAMASHU HIGHWAY (M25), ALONG THE M25, LEFT INTO THE N2, ALONG THE N2, LEFT INTO AN OFF-RAMP TO THE M41, RIGHT INTO THE M41, ALONG THE M41, LEFT INTO AN OFF-RAMP TO UMHLANGA ROCKS DRIVE, LEFT INTO UMHLANGA ROCKS DRIVE, INTO LIGHTHOUSE ROAD, LEFT INTO TANAGER WAY TO AN APPROVED TAXI RANK ON TANAGER WAY.

125 22060A21004B00049218 - INANDA TO DUBBAN

22060A21004H00049218 - INANDA TO DUHBAN: VIA SPHAGHETTI JUNCTION.
INTO MR93, ALONG MR93, INTO KWAMASHU HIGHWAY (M25), ALONG M25 TURN RIGHT INTO THE N2, ALONG THE N2, LEFT INTO THE N3 ON RAMP,
ALONG THE N3, INTO OLD DUTCH ROAD ? (LEFT INTO CENTENARY ROAD AND PROCEED TO CENTENARY ROAD TAXI RANK) OR (INTO ALICE STREET,
RIGHT INTO SOLDIERS WAY AND PROCEED TO SOLDIERS WAY TAXI RANK AND RETURN AS FOLLOWS:
RETURN ROUTES:

4.1. FROM CENTENARY ROAD TAXI RANK RETURN TO WESTERN FREEWAY, M3 AND RETURN TO STARTING POINT ALONG THE SAME ROUTE IN

REVERSE.
4.2. FROM SOLDIERS WAY TAXI RANK INTO PINE STREET AND PROCEED TO THE WESTERN FREEWAY (N3) AND RETURN TO THE STARTING POINT AS

THE AND THE ABOVE STARTING POINTS TO DURBAN : VIA NORTH COAST ROAD:
INTO MR93, ALONG THE MR93, INTO KWAMASHU HIGHWAY (M25), ALONG M25, INTO NORTH COAST ROAD, INTO UMGENI ROAD AND CONTINUE AS

PER(1.4) OR (1.5) ABOVE.

12.6 2206OA21004R00049219 - EMTSHEBHENI TO DURBAN

22060/21004R00049219 - EM15HEBHENI TO DURBAN.
FROM EMTSHEBHENI TAXI RANK ON M25/MR93, ALONG MR93, INTO KWAMASHU HIGHWAY (M25), ALONG THE M25, LEFT INTO THE N2, ALONG THE N2, LEFT INTO AN OFF-RAMP TO THE M41, RIGHT INTO THE M41, ALONG THE M41, LEFT INTO AN OFF-RAMP TO UMHLANGA ROCKS DRIVE, LEFT INTO UMHLANGA ROCKS DRIVE, INTO LIGHTHOUSE ROAD, LEFT INTO TANAGER WAY TO THE APPROVED TAXI RANK IN TANAGER WAY. RETURN ROUTE:

TIMELONIN TIGHT.

UMHLANGA ROCKS TO EMTSHEBHENI

FROM AN APPROVED TAXI RANK IN TANAGER WAY, ALONG TANAGER WAY, RIGHT INTO LAGOON DRIVE, RIGHT INTO LIGHTHOUSE ROAD, INTO UMHLANGA ROCKS DRIVE,

ALTERNATE 1

ALLERNALE THE ON-RAMP TO THE M41, ALONG THE M41, LEFT INTO THE N2, ALONG THE N2, LEFT INTO THE OFF-RAMP TO KWAMASHU HIGHWAY (M25), RIGHT INTO KWAMASHU HIGHWAY, ALONG M25, INTO MR93, AND PROCEED TO EMTSHEBHENI TAXI RANK ON M25/MR93. ALTERNATE 2

MILLINGIE 2 UMHLANGA ROCKS DRIVE, RIGHT INTO BLACKBURN ROAD, RIGHT INTO NORTH COAST ROAD, INTO KWAMASHU HIGHWAY (M25), ALONG THE M25, INTO MR93 AND PROCEED TO EMTSHEBHENI TAXI RANK ON M25/MR93.

RESTRICTION NO SETTING DOWN OF PASSENGERS ON UMHLANGA ROCKS DRIVE AND BLACKBURN ROAD ON RETURN LEG, PASSENGERS TO BE DROPPED OFF ONLY ON FORWARD LEG.

12.7 2206OA21004R00049220 - PUTCO DEPORT TO DURBAN VIA MSHAYAZAFE.

FROM EMTSHEBHENI TAXI RANK ON M25/MR93, ALONG M25, TURN RIGHT INTO KWAMSHAYAZAFE (OLD CASSIM STORE), PROCEED ALONG THAT ROAD, TURNING RIGHT BEFORE DEPART, PROCEED ALONG THE NARROW ROAD AND RETURN TURNING RIGHT INTO M25 AND PROCEED AS IN (1.4) OR (1.5) ABOVE.



LGKZNG33-2022-NOV

REGION: ALL

2206OA21004R00049221 - PUTCO DEPOT TO DURBAN
PUTCO DEPORT/SPORTS GROUND/SAWOTIFROM: EMTSHEBHENI TAXI RANK ON M25/MR93, ALONG M25, PASSING SHEMBE
MEMEORIAL/KWAMAWULA, TURN LEFT INTO A ROAD OPPOSITE THE ROAD LEADING TO THE OLD PUTCO DEPORT, ALONG THIS ROAD TURNING LEFT
JUST AFTER THE SPORTS GROUND, CONTINEU PASSING KWASAWOTI, AT THE T-JUNCTION TURN RIGHT PROCEEDING UNTIL THE T-JUNCTION
WHICH BECOMES WESTHAM DRIVE, TURN RIGHT PASSING THE SPORTS GROUND, TURN LEFT INTO M25. 12.8 12.9 22060A22060A00049240 - CHARTER SERVICE FROM INANDA TO POINTS WITHIN PROVINCE OF KZN ONLY, NO PICKING UP OR SETTING DOWN OF PASSENGERS EN ROUTE.

2206RP21004R00049209 - AMATIKWE TO DURBAN 12.10

2206HP21004400049209 - AMATIKWE TO DORBAN
FROM EMTSHEBHENI TAXI RANK ON MR25/MR93, ALONG MR93, AROUND THE CIRCLE, PROCEED TURNING RIGHT INTO M27, AND PROCEED TO
AMATIKWE(SS), AND RETURN ALONG M27, TURN LEFT INTO MR93, ALONG MR93, INTO KWAMASHU HIGHWAY(M25), ALONG M25, RIGHT INTO N2,
ALONG N2, LEFT INTO INANDA ROAD (M21) OFF-RAMP, LEFT INT INTO INANDA ROAD, ALONG INANDA ROAD, INTO SEA COW LAKE ROAD, RIGHT INTO
NORTH COAST ROAD, INTO UMGENI ROAD.

2206OA21004R00049210 - NYONI THWELENYE TO DURBAN 12.11

FROM EMTSHEBHENI TAXI RANK ON MR25/MR93, AROUND THE CIRCLE, TURNING RIGHT INTO M27, ALONG M27, PASSING HLOLOHOLO AND PROCEED ALONG ALONG ROAD TO NYONI THWELENYE, AND RETURN TO M27, ALONG M27, LEFT INTO MR93, ALONG MR93, INTO MR936, INTO KWAMASHU HIGHWAY(M25), ALONG M25, RIGHT INTO THE N2, LEFT INTO INANDA ROAD(M21) OFF-RAMP, LEFT INTO INANDA ROAD, ALONG INANDA ROAD, INTO SEA COW LAKE ROAD, RIGHT INTO NORTH COAST ROAD, INTO UMGENI ROAD AND CONTINUE AS PER (1.4) OR (1.5) BELOW.

2206OA21004R00049213 - EMSTHEBHENI TO DURBAN VIA EMACHOBENI (INANDA) / GWALA'S HOUSE 12.12

FROM THE STARTING POINT AT EMSTHABHENI TAXI RANK ON M25/MR93, ALONG MR93, AROUND THE CIRCLE, PROCEED STRAIGHT PASSING INANDA POLICE STATION, ALONG NEWLANDS EXPRESS WAY (D138), ALONG NEWLANDS EXPRESS WAY, TURNING LEFT INTO DALMENY ROAD, CONTINUE PASSING (ETHEMBENI) STORE TO EMEPHENI.

ALONG DALMENNY ROAD, TURNING LEFT INTO NEWLANDS EXPRESS WAY, PROCEED ALONG NEWLANDS EXPRESS WAY TO GWALA'S HOUSE AND RETURN ALONG NEWLANDS EXPRESS WAY, INTO MR93, ALONG MR93, INTO KWAMASHU HIGHWAY (M25), ALONG M25, RIGHT INTO N2, ALONG N2, LEFT INTO M25 OFF-RAMP, (LEFT INTO M21 (INANDA ROAD), ALONG M21, INTO SEA COW LAKE ROAD, RIGHT INTO NORTH COAST ROAD, RIGHT INTO NORTH COAST ROAD OR PROCEED ALONG THE OFF-RAMP, TURN LEFT INTO M19 (UMGENI ROAD) INTO UMGENI ROAD (R102), ALONG UMGENI ROAD, AND CONTINUE AS PER (1.4) OR (1.5).

2206OA21004R00049214 - NGONGWENI TO DURBAN 12.13

FROM THE TAXI RANK AT EMSTHEBHENI ON M25/MR93, ALONG MR93 PASSING THE TRAFFIC CIRCLE INTO NEWLANDA EXPRESS WAY (P138), ALONG P138, TURING RIGHT AFTER PASSING EMASTEBHENI, CONTINUE ALONG THE ROADP138, TURNING RIGHT AFTER PASSING EMASTEBHISINI, CONTINUE ALONG THE ROAD TURNING RIGHT INTO OLD MACHOBENI ROAD, TURN LEFT NEAR THE OLD POST OFFICE BUILDING AND CONTINUE PASSING ZIMELENI STORE CONTINUE PASSING VUSUKUKHANYA PRIMARY SCHOOL. AT THE T-JUNCTION WITH M27 AND PROCEED UNTIL THE T-JUNCTION WITH M27 AND PROCEED TO EMTSHEBHENI TAXI RANK ON M25/MR93.

2206LS2206OA00049231 - RETURN ROUTES: DURBAN TO INANDA (EMTSHEBHENI TAXI BANK) 12.14

3.1. FROM SOLDIERS WAY TAXI RANK, RIGHT INTO FIELD STREET, INTO ALBERT STREET, INTO UMGENI ROAD (R102) INTO NORTH COAST ROAD, INTO KWAMASHU HIGHWAY (M25), INTO MR93 AND PROCEED TO EMTSHEBHENI TAXI RANK AND TO ANY OF THE STARTING POINTS MENTIONED IN THE FORWARD JOURNEY.

3.2. RIGHT INTO FIELD STREET, LEFT INTO LEOPOLD STREET, INTO CANNONGATE ROAD INTO THE N3, ALONG THE N3 (WEST BOUND), INTO THE N2, ALONG THE N2, LEFT INTO KWAMASHU HIGHWAY (M25), ALONG THE M25AND PROCEED AS IN (1.4.) ABOVE IN REVERSE TO THE STARTING POINT.

2206LS2206OA00049232 - FROM CENTENARY ROAD TAXI RANK. 12.15

> RIGHT INTO MARKET ROAD, LEFT INTO ALICE STREET, LEFT INTO ALBERT STREET INTO UMGENI ROAD, INTO NORTH COAST ROAD, INTO KWAMASHU HIGHWAY (M25) INTO M93, PROCEED TO EMTSHEBHENI TAXI RANK AND TO ANY OF THE STARTING POINTS MENTIONED ON THE FORWARD JOURNE' IN REVERSE.

RIGHT INTO MARKET ROAD, ALONG MARKET ROAD, RIGHT INTO LEOPOLD STREET, INTO CANONGATE ROAD, INTO THE N3 ALONG THE N3 (WEST BOUND), INTO THE N2 ALONG THE N2, LEFT INTO KWAMASHU HIGHWAY (M25), ALONG THE M25 AND PROCEED A IN (1.5) ABOVE IN REVERSE TO THE STARTING.

12.16

2206O52206LS00049239 - CENTENARY TO SOLDIERS WAY FROM ANY OF THE ABOVE STARTING POINTS TO DURBAN:VIA NORTH COAST ROAD:INTO MR93,ALONG THE MR93, INTO KWAMASUH HIGHWAY (M25) ALONG M25,INTO NORTH COAST ROAD, INTO UMGENI ROAD AND CONTINUE AS PER (1.4)OR(1.5).

2206OA21004R00049208 - 1. MTSEBHENI TO DURBAN VIA EKUKHANYENI. 12.17

1.1 EKUKHANYENI TO DURBAN

1.1 ERUKHANYENI TO DUNBAN
FROM EMTSHEBHENI TAXI RANK(DESPATCHING POINT)ONM25/MR93, ALONG MR93, AROUND THA CIRCLE, PROCEED AND TURNING RIGHT INTO M27,
ALONG M27 AND PROCEED INTO EKUKHANYENI, RETURN ALONG M27, TURNING LEFT INTO MR93, ALONG MR93, INTO KWAMASHU HIGHWAY(M25),
ALONG M25, RIGHT INTO N2, ALONG THE N2, TURNING LEFT AT THE OFF-RAMP TO M21(INANDA ROAD), LEFT INTO INANDA ROAD, INTO SEA COW
LAKE ROAD, RIGHT INTO NORTH COAST ROAD, INTO UMGENI ROAD AND CONTINUE AS PER(1.4) OR (1.5)BELOW, PICKING UP AND DROPPING OFF EN

12.18 2206OA2206LS00049211 - 1.4 MTSHEBHENI TO DURBAN VIA NGOQOKAZI.

NGOQOKAZI TO DURBAN.

FROM THE STARTING POINT AT EMTSHEBHENI TAXI RANK ON MR25/MR93,ALONG MR93 AROUND THE CIRCLE, TURNING RIGHT INTO M27, ALONG M27, LEFT INTO MR93/M25, ALONG M25, INTO KWA-MASHU HIGHWAY(M25), TURN RIGHT INTO N2, ALONG THE N2, TURN LEFT INTO THE M21 (INANDA ROAD)OFF-RAMP, LEFT INTO M21, INTO SEA COW LAKE ROAD, RIGHT INTO NORTH COAST ROAD, INTO SOLDIER'S WAY AND PROCEED TO SOLDIER'S WAY TAXI RANK, OR RIGHT INTO LEOPOLD STREET, RIGHT INTO WARWICK AVENUE, INTO CENTENARY ROAD AND PROCEED TO CENTENARY ROAD



LGKZNG33-2022-NOV

REGION: ALL

Application Number: APP0146807 1)

3) Applicant: JP MNYANDU

ID NO. 5004140267086 Association: INANDA TAXI OWNERS ASSOCIATION

Existing Licence Holder: BH MNYANDU 5)

ID NO. 5108185505084

4094 Existing Licence Holder Address: 200 STELLA ROAD 6)

HILLARY **DURBAN** 4094

Applicant Address:

200 STELLA RD HILLARY **DURBAN**

Type of application: DECEASED TRANSFER 7)

Vehicle Type: MINIBUS 9)

Operating Licence Number: LGKZN1403002782 8)

Gazette Number: LGKZNG33-2022-NOV

1 X 15 (SEATED) + 0 (STANDING) 10)

Region: GREATER NORTH 11)

2206OA2206LS00049212 - 1.5 EMTSHEBHENI TO DURBAN VIA CONGO INANDA: 12.1 CONGO TO DURBAN

CONGO TO DORBAIN
FROM THE STARTING POINT AT EMSTHEBHENI TAXI RANK ON M25/MR93, ALONG MR93 AROUND THE CIRCLE, TURNING RIGHT INTO M27, ALONG M27,
TURNING RIGHT INTO UN-NAMED ROAD AND PROCEED TO CONGO AND RETURN ALONG THE SAME ROUTE TURNING LEFT INTO M27, ALONG M27,
TURN LEFT INTO MR93, ALONG MR93, INTO KWAMASHU HIGHWAY (M25), INTO NORTH COAST ROAD (R12), INTO UMGENI ROAD, (INTO SOLDIER'S WAY AND PROCEED TO SOLDIER'S WAY TAXI RANK), OR (RIGHT INTO LÈOPÓLD STREET, RIGHT INTO WARWIĆK AVENUE, INTO CENTENARY ROAD, AND PROCEED TO CENTENARY ROAD TAXI RANK). ALTERNATIVELY

2)

4)

UMGENI ROAD.-(LEFT INTO ARGYLE ROAD. RIGHT INTO BRICKHILL ROAD. INTO POINT ROAD. RIGHT INTO BAY TERRACE. RIGHT INTO STANGER UMGEN HOAD, (LEFT INTO ARGYLE HOAD, HIGHT INTO SHICKHILL HOAD, INTO POINT HOAD, HIGHT INTO BAY TEMHACE, HIGHT INTO STANGEH STREET, LEFT INTO ORDNANCE ROAD, LEFT INTO SOLDIER'S WAY, RIGHT INTO QUEEN STREET, RIGHT INTO FIELD STREET AND PROCEED TO SOLDIER'S WAY TAXI RANK). SOLDIER'S WAY, RIGHT INTO QUEEN STREET, INTO RUSSEL STREET, LEFT INTO LEOPOLD STREET, RIGHT INTO WARWICK AVENUE, INTO CENTENARY ROAD AND PROCEED TO CENTENARY ROAD TAXI RANK. SOLDIER'S WAY, RIGHT INTO PINE STREET, INTO RUSSEL STREET, LEFT INTO LEOPOLD SREET, RIGHT INTO WARWICK AVENUE, INTO CENTENARY ROAD AND PROCEED TO CENTENARY ROAD TAXI RANK. RIGHT INTO LEOPOLD STREET, RIGHT INTO WARWICK AVENUE, RIGHT INTO ALICE STREET, RIGHT INTO SOLDIER'S WAY AND PROCEED TO SOLDIER'S WAY TAXI RANK.

2206OA21004R00049215 - EMTSHEBHENI TO DURBAN VIA NAMIBIA (INANDA): 12.2

NAMIBIA TO DURBAN NAMIBIA TO DURBAN
FROM THE STARTING POINT AT EMTSHEBHENI TAXI RANK ON M25/MR93, ALONG MR93 AROUND THE CIRCLE, PROCEED STRAIGHT PASSING INANDA
POLICE STATION, ALONG NEWLANDS EXPRESS WAY, TURNING INTO F16 TREE ROAD, ALONG F16 TREE ROAD, TURNING LEFT INTO AN UN-NAMED
ROAD TO NAMIBIA, CONTINUE ALONG AN UN-NAMED ROAD, TURN RIGHT INTO F16 TREE ROAD, RIGHT INTO NEWLANDS EXPRESS WAY, ALONG
NEWLANDS EXPRESS WAY, INTO MR93, ALONG MR93, INTO KWAMASHU HIGHWAY (M25), ALONG M25, TURN RIGHT INTO N2, ALONG N2, LEFT INTO
M21 OFF-RAMP, CONTINUE ALONG THE OFF-RAMP TO THE INTERSECTION WITH M19 (UMGENI ROAD), LEFT INTO M19, INTO UMGENI ROAD (R102),
ALONG UMGENI ROAD AND CONTINUE AS PER (1.4) OR (1.5) ABOVE.

12.3

2206OA21004R00049216 - INANDA TO DURBAN
INANDA GLEBE/ NAMIBIA/ MASTEBHINI/ NONHLANHLA'S PLACE FROM EMTSHEBHENI TAXI RANK ON M25/MR93, ALONG THE M25, PASSING THE
TRAFFIC CIRCLE, INTO NEWLANDS EXPRESS WAY (P138), PASSING INANDA POLICE STATION-(INTO EMASTEBHISINI OR TURN LEFT INTO BHEKUZULU
DRIVE, ALONG BHEKUZULU DRIVE, TURN LEFT INTO A ROAD LEADING TO NAMIBIA AND RETURN TURNING TO BHEKUZULU DRIVE OR DRIVE OR TURNING LEFT
INTO ITHENDE DRIVE PASSING THE FIRST LEFT, TURNING LEFT JUST BEFORE ETHEMBENI BUTCHERY, ALONG THIS ROAD UNTIL THE T-JUNCTION WITH BHEKUZULU DRIVE, TURN LEFT INTO BHEKUZULU DRIVE, RIGHT INTO P138 AND PROCEED TO TAXI RANK IN EMTSHEBHENI ON M25/MR93.

12.4 2206OA21004R00049217 - EMTSHEBHENI TO UMHLANGA ROCKS

FROM EMTSHEBHENI TAXI RANK ON M25/MR93, ALONG MR93, INTO KWAMASHU HIGHWAY (M25), ALONG THE M25, LEFT INTO THE N2, ALONG THE N2, LEFT INTO AN OFF-RAMP TO THE M41, RIGHT INTO THE M41, ALONG THE M41, LEFT INTO AN OFF-RAMP TO UMHLANGA ROCKS DRIVE, LEFT INTO UMHLANGA ROCKS DRIVE, INTO LIGHTHOUSE ROAD, LEFT INTO TANAGER WAY TO AN APPROVED TAXI RANK ON TANAGER WAY.

125 22060A21004B00049218 - INANDA TO DUBBAN

22060A21004400049218 - INVANDA TO DOBDAN FROM ANY OF THE ABOVE ROUTES IN 1 TO DURBAN: VIA SPHAGHETTI JUNCTION.
INTO MR93, ALONG MR93, INTO KWAMASHU HIGHWAY (M25), ALONG M25 TURN RIGHT INTO THE N2, ALONG THE N2, LEFT INTO THE N3 ON RAMP, ALONG THE N3, INTO OLD DUTCH ROAD ? (LEFT INTO CENTENARY ROAD AND PROCEED TO CENTENARY ROAD TAXI RANK) OR (INTO ALICE STREET, RIGHT INTO SOLDIERS WAY AND PROCEED TO SOLDIERS WAY TAXI RANK AND RETURN AS FOLLOWS: RETURN ROUTES:

4.1. FROM CENTENARY ROAD TAXI RANK RETURN TO WESTERN FREEWAY, M3 AND RETURN TO STARTING POINT ALONG THE SAME ROUTE IN

REVERSE.
4.2. FROM SOLDIERS WAY TAXI RANK INTO PINE STREET AND PROCEED TO THE WESTERN FREEWAY (N3) AND RETURN TO THE STARTING POINT AS

IN 9-1.
5. FROM ANY OF THE ABOVE STARTING POINTS TO DURBAN : VIA NORTH COAST ROAD:
INTO MR93, ALONG THE MR93, INTO KWAMASHU HIGHWAY (M25), ALONG M25, INTO NORTH COAST ROAD, INTO UMGENI ROAD AND CONTINUE AS PER(1.4) OR (1.5) ABOVE.

12.6 2206OA21004R00049219 - EMTSHEBHENI TO DURBAN

22060/21004R00049219 - EM15HEBHENI TO DURBAN.
FROM EMTSHEBHENI TAXI RANK ON M25/MR93, ALONG MR93, INTO KWAMASHU HIGHWAY (M25), ALONG THE M25, LEFT INTO THE N2, ALONG THE N2, LEFT INTO AN OFF-RAMP TO THE M41, RIGHT INTO THE M41, ALONG THE M41, LEFT INTO AN OFF-RAMP TO UMHLANGA ROCKS DRIVE, LEFT INTO UMHLANGA ROCKS DRIVE, INTO LIGHTHOUSE ROAD, LEFT INTO TANAGER WAY TO THE APPROVED TAXI RANK IN TANAGER WAY. RETURN ROUTE:

TIMELONIN TIGHT.

UMHLANGA ROCKS TO EMTSHEBHENI

FROM AN APPROVED TAXI RANK IN TANAGER WAY, ALONG TANAGER WAY, RIGHT INTO LAGOON DRIVE, RIGHT INTO LIGHTHOUSE ROAD, INTO UMHLANGA ROCKS DRIVE,

ALTERNATE 1

ALLERNALE THE ON-RAMP TO THE M41, ALONG THE M41, LEFT INTO THE N2, ALONG THE N2, LEFT INTO THE OFF-RAMP TO KWAMASHU HIGHWAY (M25), RIGHT INTO KWAMASHU HIGHWAY, ALONG M25, INTO MR93, AND PROCEED TO EMTSHEBHENI TAXI RANK ON M25/MR93. ALTERNATE 2

MILLINGIE 2 UMHLANGA ROCKS DRIVE, RIGHT INTO BLACKBURN ROAD, RIGHT INTO NORTH COAST ROAD, INTO KWAMASHU HIGHWAY (M25), ALONG THE M25, INTO MR93 AND PROCEED TO EMTSHEBHENI TAXI RANK ON M25/MR93.

RESTRICTION NO SETTING DOWN OF PASSENGERS ON UMHLANGA ROCKS DRIVE AND BLACKBURN ROAD ON RETURN LEG, PASSENGERS TO BE DROPPED OFF ONLY ON FORWARD LEG.

12.7 2206OA21004R00049220 - PUTCO DEPORT TO DURBAN VIA MSHAYAZAFE.

FROM EMTSHEBHENI TAXI RANK ON M25/MR93, ALONG M25, TURN RIGHT INTO KWAMSHAYAZAFE (OLD CASSIM STORE), PROCEED ALONG THAT ROAD, TURNING RIGHT BEFORE DEPART, PROCEED ALONG THE NARROW ROAD AND RETURN TURNING RIGHT INTO M25 AND PROCEED AS IN (1.4) OR (1.5) ABOVE.



LGKZNG33-2022-NOV

REGION: ALL

2206OA21004R00049221 - PUTCO DEPOT TO DURBAN
PUTCO DEPORT/SPORTS GROUND/SAWOTIFROM: EMTSHEBHENI TAXI RANK ON M25/MR93, ALONG M25, PASSING SHEMBE
MEMEORIAL/KWAMAWULA, TURN LEFT INTO A ROAD OPPOSITE THE ROAD LEADING TO THE OLD PUTCO DEPORT, ALONG THIS ROAD TURNING LEFT
JUST AFTER THE SPORTS GROUND, CONTINEU PASSING KWASAWOTI, AT THE T-JUNCTION TURN RIGHT PROCEEDING UNTIL THE T-JUNCTION
WHICH BECOMES WESTHAM DRIVE, TURN RIGHT PASSING THE SPORTS GROUND, TURN LEFT INTO M25. 12.8

2206RP21004R00049209 - AMATIKWE TO DURBAN
FROM EMTSHEBHENI TAXI RANK ON MR25/MR93, ALONG MR93, AROUND THE CIRCLE, PROCEED TURNING RIGHT INTO M27, AND PROCEED TO
AMATIKWE(SS), AND RETURN ALONG M27, TURN LEFT INTO MR93, ALONG MR93, INTO KWAMASHU HIGHWAY(M25), ALONG M25, RIGHT INTO N2,
ALONG N2, LEFT INTO INANDA ROAD (M21) OFF-RAMP, LEFT INT INTO INANDA ROAD, ALONG INANDA ROAD, INTO SEA COW LAKE ROAD, RIGHT INTO 129 NORTH COAST ROAD, INTO UMGENI ROAD.

2206OA21004B00049210 - NYONI THWELENYE TO DURBAN 12.10

FROM EMTSHEBHENI TAXI RANK ON MR25/MR93, AROUND THE CIRCLE, TURNING RIGHT INTO M27, ALONG M27, PASSING HLOLOHOLO AND PROCEED ALONG ALONG ROAD TO NYONI THWELENYE, AND RETURN TO M27, ALONG M27, LEFT INTO MR93, ALONG M893, INTO MR936, INTO M8936, INTO M893, INTO M8936, INTO M936, INTO M936

12.11 2206OA21004R00049213 - EMSTHEBHENI TO DURBAN VIA EMACHOBENI (INANDA) / GWALA'S HOUSE

FROM THE STARTING POINT AT EMSTHABHENI TAXI RANK ON M25/MR93, ALONG MR93,AROUND THE CIRCLE, PROCEED STRAIGHT PASSING INANDA POLICE STATION, ALONG NEWLANDS EXPRESS WAY(D138), ALONG NEWLANDS EXPRESS WAY, TURNING LEFT INTO DALMENY ROAD, CONTINUE PASSING (ETHEMBENI) STORE TO EMEPHENI.

ALONG DALMENNY ROAD, TURNING LEFT INTO NEWLANDS EXPRESS WAY, PROCEED ALONG NEWLANDS EXPRESS WAY TO GWALA'S HOUSE AND RETURN ALONG NEWLANDS EXPRESS WAY, INTO MR93, ALONG MR93, INTO KWAMASHU HIGHWAY (M25), ALONG M25, RIGHT INTO N2, ALONG N2, LEFT INTO M25 OFF-RAMP, (LEFT INTO M21 (INANDA ROAD), ALONG M21, INTO SEA COW LAKE ROAD, RIGHT INTO NORTH COAST ROAD, RIGHT INTO NORTH COAST ROAD OR PROCEED ALONG THE OFF-RAMP, TURN LEFT INTO M19 (UMGENI ROAD) INTO UMGENI ROAD (R102), ALONG UMGENI ROAD, AND CONTINUE AS PER (1.4) OR (1.5).

12.12 2206OA21004R00049214 - NGONGWENI TO DURBAN

FROM THE TAXI RANK AT EMSTHEBHENI ON M25/MR93, ALONG MR93 PASSING THE TRAFFIC CIRCLE INTO NEWLANDA EXPRESS WAY (P138), ALONG P138, TURING RIGHT AFTER PASSING EMASTEBHISINI, CONTINUE ALONG THE ROADP138, TURNING RIGHT AFTER PASSING EMASTEBHISINI, CONTINUE ALONG OLD MACHOBENI ROAD, ALONG OLD MACHOBENI ROAD, TURN LEFT NEAR THE OLD POST OFFICE BUILDING AND CONTINUE PASSING ZIMELENI STORE CONTINUE PASSING VUSUKUKHANYA PRIMARY SCHOOL. AT THE T-JUNCTION WITH M27 AND PROCEED UNTIL THE T-JUNCTION WITH M27 AND PROCEED TO EMTSHEBHENI TAXI RANK ON M25/MR93.

12.13 2206LS2206OA00049231 - RETURN ROUTES: DURBAN TO INANDA (EMTSHEBHENI TAXI RANK)

3.1. FROM SOLDIERS WAY TAXI RANK, RIGHT INTO FIELD STREET, INTO ALBERT STREET, INTO UMGENI ROAD (R102) INTO NORTH COAST ROAD INTO KWAMASHU HIGHWAY (M25), INTO MR93 AND PROCEED TO EMTSHEBHENI TAXI RANK AND TO ANY OF THE STARTING POINTS MENTIONED IN

3.2. RIGHT INTO FIELD STREET, LEFT INTO LEOPOLD STREET, INTO CANNONGATE ROAD INTO THE N3, ALONG THE N3 (WEST BOUND), INTO THE N2, ALONG THE N2, LEFT INTO KWAMASHU HIGHWAY (M25), ALONG THE M25AND PROCEED AS IN (1.4.) ABOVE IN REVERSE TO THE STARTING POINT.

2206LS2206OA00049232 - FROM CENTENARY ROAD TAXI RANK. 12.14

RIGHT INTO MARKET ROAD, LEFT INTO ALICE STREET, LEFT INTO ALBERT STREET INTO UMGENI ROAD, INTO NORTH COAST ROAD, INTO KWAMASHU HIGHWAY (M25) INTO M93, PROCEED TO EMTSHEBHENI TAXI RANK AND TO ANY OF THE STARTING POINTS MENTIONED ON THE FORWARD JOURNEY IN REVERSE.

12.15

RIGHT INTO MARKET ROAD, ALONG MARKET ROAD, RIGHT INTO LEOPOLD STREET, INTO CANONGATE ROAD, INTO THE N3 ALONG THE N3 (WEST BOUND), INTO THE N2 ALONG THE N2, LEFT INTO KWAMASHU HIGHWAY (M25), ALONG THE M25 AND PROCEED A IN (1.5) ABOVE IN REVERSE TO THE STARTIÑG

2206O52206LS00049239 - CENTENARY TO SOLDIERS WAY FROM ANY OF THE ABOVE STARTING POINTS TO DURBAN:VIA NORTH COAST ROAD:INTO MR93,ALONG THE MR93, INTO KWAMASUH HIGHWAY (M25) ALONG M25,INTO NORTH COAST ROAD, INTO UMGENI ROAD AND CONTINUE AS PER (1.4)OR(1.5).

2206OA21004R00049208 - 1. MTSEBHENI TO DURBAN VIA EKUKHANYENI. 12.16

1 1 EKLIKHANYENI TO DURBAN

1.1 ENGNAMYEN TO DUBBAN
FROM EMTSHEBHENI TAXI RANK(DESPATCHING POINT)ONM25/MR93, ALONG MR93, AROUND THA CIRCLE, PROCEED AND TURNING RIGHT INTO M27,
ALONG M27 AND PROCEED INTO EKUKHANYENI, RETURN ALONG M27, TURNING LEFT INTO MR93, ALONG MR93, INTO KWAMASHU HIGHWAY(M25),
ALONG M25, RIGHT INTO N2, ALONG THE N2, TURNING LEFT AT THE OFF-RAMP TO M21(INANDA ROAD), LEFT INTO INANDA ROAD, INTO SEA COW
LAKE ROAD, RIGHT INTO NORTH COAST ROAD, INTO UMGENI ROAD AND CONTINUE AS PER(1.4) OR (1.5)BELOW, PICKING UP AND DROPPING OFF EN

12.17 2206OA2206LS00049211 - 1.4 MTSHEBHENI TO DURBAN VIA NGOQOKAZI.

NGOOOKAZI TO DURBAN

NGOGORAZI TO DURBAN.
FROM THE STARTING POINT AT EMTSHEBHENI TAXI RANK ON MR25/MR93,ALONG MR93 AROUND THE CIRCLE, TURNING RIGHT INTO M27, ALONG
M27, LEFT INTO MR93/M25, ALONG M25, INTO KWA-MASHU HIGHWAY (M25), TURN RIGHT INTO N2, ALONG THE N2, TURN LEFT INTO THE M21 (INANDA
ROAD)OFF-RAMP, LEFT INTO M21, INTO SEA COW LAKE ROAD, RIGHT INTO NORTH COAST ROAD, INTO SOLDIER'S WAY AND PROCEED TO SOLDIER'S WAY TAXI RANK, OR RIGHT INTO LEOPOLD STREET, RIGHT INTO WARWICK AVENUE, INTO CENTENARY ROAD AND PROCEED TO CENTENARY ROAD



LGKZNG33-2022-NOV

REGION: ALL

1)	Application	Number:	APP0146849

Applicant: S DEWRAJ ID NO. 6406045210088 Association: NOT AVAILABLE 3)

Existing Licence Holder: NOT APPLICABLE **ID NO.** NOT APPLICABLE 5)

Type of application: NEW OPERATING LICENCE 7)

Vehicle Type: MOTORCAR 9) Region: UMGUNGUNDLOVU 11)

Gazette Number: LGKZNG33-2022-NOV 2)

Applicant Address: 33 REDWOOD CRESCENT ,PANORAMA PMB 4)

Existing Licence Holder Address: NOT APPLICABLE 6)

Operating Licence Number: LGKZN0404000284 8)

1 X 4 (SEATED) + 0 (STANDING) 10)

KZPRERC2800019 - WITHIN A RADIUS OF 50 (FIFTY) KILOMETERS FROM THE CITY HALL TAXI RANK IN PIETERMARITZBURG. 12.1



LGKZNG33-2022-NOV

	A P. A HANDANITANDO		
	Applicant: UJ MNTAMBO ID NO. 5707100265086 Association: OSIZWENI UTRECHT B.TAXI ASSOCIATION	4)	Applicant Address: PO BOX 51724 OSIZWENI
	Existing Licence Holder: NOT APPLICABLE ID NO. NOT APPLICABLE	6)	2952 Existing Licence Holder Address: NOT APPLICABLE
7)	Type of application: NEW OPERATING LICENCE	8)	Operating Licence Number: LGKZN0103000063
9)	Vehicle Type: MINIBUS	10)	1 X 15 (SEATED) + 0 (STANDING)
11)	Region: AMAJUBA		
12.1	2100F521005B10047394 - NEWCASTLE TO NONGOMA		
	FROM NEWCASTLE TAXI RANK, LEFT KIRKLAND, RIGHT ALLEN STREET, LEF NONGOMA TAXI RANK AND RETURN.	T N11, F	RIGHT MR483, RIGHT R34 LEFT R33 ONTO R69 RIGHT INTO R618 TO
12.2	2100F52100NE10047395 - NEWCASTLE TO EMPANGENI		
	FROM NEWCASTLE TAXI RANK TURN LEFT INTO KIRKLAND STREET, TURN I MR483, TURN RIGHT INTO R34, INTO THE TAXI RANK IN EMPANGENI AND RE		ITO ALLEN STREET, TURN LEFT INTO N11, TURN RIGHT INTO
12.3	2100F52100GN10047396 - NEWCASTLE TO NQUTHU		
	FROM NEWCASTLE TAXI RANK LEFT KIRKLAND RIGHT ALLEN STREET LEFT RANK AND RETURN.	N11 RIG	SHT MR483 RIGHT R34 ONTO NKANDE ROAD TO NQUTHU TAXI
12.4	2100F52100M110047397 - NEWCASTLE TO DUMBE		
	FROM NEWCASTLE TAXI RANK, LEFT KIRKLAND RIGHT ALLEN LEFT N11 LEF PAULPIETERSBURG AND RETURN.	T MR48	3 RIGHT R34 LEFT R33 RIGHT DUMBE TAXI RANK IN
12.5	2100F521004R10047398 - NEWCASTLE TO VRYHEID		
	FROM NEWCASTLE TAXI RANK, LEFT INTO KIRKLAND RIGHT ALLEN STREET RETURN.	LEFT M	IR483 RIGHT R34 LEFT R33 LEFT TO R33 VRYHEID TAXI RANK AND
12.6	2100F52100H310047399 - NEWCASTLE TO DURBAN		
	FROM NEWCASTLE TAXI RANK, LEFT KIRKLAND, RIGHT ALLEN STREET, RIG RIGHT TO UMGENI ROAD DURBAN TAXI RANK AND RETURN.	iHT N11,	LEFT N3, LEFT INTO ALICE STREET LEFT INTO ALBERT STREET
12.7	2202BQ2207BP10189241 - NEWCASTLE TO DUNDEE		
12.8	FROM NEWCASTLE TAXI RANK, LEFT KIRKLAND, RIGHT ALLEN STREET, RIG 2100F521003Q10047401 - NEWCASTLE TO DUNDEE	HT N11,	LEFT R621 LEFT R68 TO DUNDEE TAXI RANK AND RETURN
12.0		IT N/4 4 1	FET DOOL LEFT DOO TO DUNDEE TAVEDANIK AND DETUDN
12.9	FROM NEWCASTLE TAXI RANK, LEFT KIRKLAND RIGHT ALLEN STREET RIGH 2100F521003Q10047402 - UTRECHT TO NEWCASTLE	11 NIII L	EFT H021 LEFT H08 TO DUNDEE TAXI HANK AND RETURN.
	FROM UTRECHT TAXI RANK INTO R34, INTO MR483, INTO N11, INTO ALLEN S RANK IN NEWCASTLE.	STREET,	RIGHT INTO VOORTREKKER STREET TO TERMINAS STREET TAXI
12.10	2202BS2100F600047408 - OSIZWENI TAXI RANK TO UTRECHT TAXI RANK		
	FROM OSIZWENI TAXI RANK, RIGHT INTO MR483, LEFT R34, RIGHT TO UTRE	CHT TA	XI RANK AND RETURN.
12.11	2100F62100F500047411 - MEMEZANI STORE TO NEWCASTLE (TERMINUS ST	REET TA	XI RANK)
	FROM MEMEZANI STORE, JOHNSTONE FARM, TURN RIGHT INTO MR483, TU STREET, LEFT INTO HARDING STREET, RIGHT INTO ALLEN STREET, LEFT IN TERMINUS STREET TAXI RANK NEWCASTLE AND RETURN.		
12.12	2202BS2100F600047418 - OSIZWENI TOP RANK P209 TO KWA-MDAKANE TAX	(I RANK	
	FROM OSIZWENI TOP RANK P209 ROAD TO KWA-MDAKANE TAXI RANK AND	RETUR	N.
12.13	2202BQ2206LS10189243 - NEWCASTLE TO DURBAN		
	FROM NEWCASTLE TAXI RANK TURN LEFT INTO KIRKLAND THEN TURNS RI LEFT INTO N3 THEN TURNS LEFT INTO ALICE STREET THEN TURNS LEFT IN TAXI RANK AND RETURN.		
12.14	2202BQ22076I10189247 - NEWCASTLE TO NONGOMA		
	FROM NEWCASTLE TAXI RANK TURN LEFT INTO KIRKLAND THEN TURNS RI RIGHT INTO MR483 THEN TURNS RIGHT INTO R34 THEN TURNS LEFT INTO RANK AND RETURN.		
12.15	2202BQ2207J810189248 - NEWCASTLE TO PAULPIETERSBURG		
	FROM NEWCASTLE TAXI RANK TURN LEFT INTO KIRKLAND THEN TURNS RI MR483 THEN TURN RIGHT INTO R34 THEN TURN LEFT INTO R33 THEN TURN		
12.16	2202BQ2202BQ00189240 - UTRECHT TO NEWCASTLE		
	FROM UTRECHT TAXI RANK INTO R34 THEN INTO MR483 THEN INTO N11 TH TO TERMINAS STREET TAXI RANK IN NEWCASTLE.	IEN INTO	ALLEN STREET THEN RIGHT INTO VOORTREKKER STREET THEN



GAZETTE LGKZNG33-2022-NOV REGION: ALL

12.17	2202BQ2207GY10189245 - NEWCASTLE TO NQUTHU
	FROM NEWCASTLE TAXI RANK TURN LEFT INTO KIRKLAND THEN TURNS RIGHT INTO ALLEN STREET THEN TURNS LEFT INTO N11 THEN TURNS RIGHT INTO MR483 THEN TURNS RIGHT INTO R34 ONTO NKANDE ROAD TO NQUTHU TAXI RANK AND RETURN.
12.18	2202BQ2207XJ10189246 - NEWCASTLE TO EMPANGENI
	FROM NEWCASTLE TAXI RANK, TURN LEFT INTO KIRKLAND STREET THEN TURN RIGHT INTO ALLEN STREET THEN TURN LEFT INTO N11 THEN TURN RIGHT INTO MR483 THEN TURN RIGHT INTO R34 THEN TO THE TAXI RANK IN EMPANGENI AND RETURN.
12.19	K2NPR32000882OL98665 - OSIZWENI TO NEWCASTLE MALL.
	FROM OSIZWENI TAXI RANK PICK UP PASSENGERS AT OBI STREET, LEFT TO P483, PICK UP PASSENGERS REACH THE PLACE CALLED NINE MILES, PICK UP PASSENGERS, PASS MADADENI INTERSECTION, LEFT TO N11, PICK AND DROP UP PASSENGERS, RIGHT TO ALLEN STREET, LEFT TO NEWCASTLE MALL AND RETURN ON THE SAME ROUTE.

CONTINUES ON PAGE 258 OF BOOK 3

Printed by and obtainable from the Government Printer, Bosman Street, Private Bag X85, Pretoria, 0001. Contact Centre Tel: 012-748 6200. eMail: info.egazette@gpw.gov.za Publications: Tel: (012) 748 6053, 748 6061, 748 6065



KwaZulu-Natal Province KwaZulu-Natal Province Isifundazwe saKwaZulu-Natali

Provincial Gazette • Provinsiale Koerant • Igazethi Yesifundazwe

(Registered at the post office as a newspaper) • (As 'n nuusblad by die poskantoor geregistreer) (Irejistiwee njengephephandaba eposihhovisi)

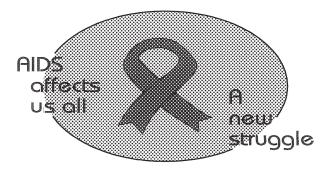
Vol: 16

PIETERMARITZBURG

15 DECEMBER 2022 15 DESEMBER 2022 No: 2488

Part 3 of 3

We all have the power to prevent AIDS



Prevention is the cure

AIDS HEWUNE

0800 012 322

DEPARTMENT OF HEALTH

N.B. The Government Printing Works will not be held responsible for the quality of "Hard Copies" or "Electronic Files" submitted for publication purposes







LGKZNG33-2022-NOV

REGION: ALL

Application Number: APP0146858 1)

3) Applicant: BB CELE ID NO. 7208235387083

Association: DURBAN & DISTRICT TAXI ASSOCIATION

Existing Licence Holder: NOT APPLICABLE **ID NO.** NOT APPLICABLE 5)

Type of application: NEW OPERATING LICENCE 7)

Vehicle Type: MINIBUS TAXI 9)

Region: DURBAN CENTRAL 11)

Gazette Number: LGKZNG33-2022-NOV 2)

4) Applicant Address: 65 WARDFIELD AVENUE NEWLANDS WEST 4037

Existing Licence Holder Address: 6)

NOT APPLICABLE

Operating Licence Number: LKNKZN0143418 8)

1 X 9-16 (SEATED) + 0 (STANDING) 10)

12.1 2206LS22068T10051999 - DURBAN TO PIETERMARITZBURG

INBOUND

FROM APPROVED TAXI RANK ON ALICE STREET, TURN RIGHT INTO GREY STREET, AND FROM APPROVED TAXI RANK 38, GREY STREET, PROCEED ALONG GREY STREET, TURN RIGHT INTO LEOPOLD STREET, INTO CANNONGATE ROAD, RIGHT INTO N3, ALONG THE N3, AND ARRIVING AT OFF-RAMP INDICATING PIETERMARITZBURG, TURN LEFT INTO GREYTOWN ROAD, PROCEED UP UNTIL ARRIVING AT MARKET SQUARE ON CHURCH STREET AND RANK.

CONDITIONS

PASSENGERS TO BE DROPPED OFF ONLY AT DESIGNATED MINIBUS TAXI STOPPING AREA AND NO PICKING UP OF PASSENGERS IN THE PINETOWN AREA.

OUTBOUND

FROM MARKET SQUARE RANK, PROCEED ALONG CHURCH STREET, RIGHT INTO N3, PROCEED ALONG N3, LEFT M13, LEFT OLD MAIN ROAD, RIGHT CROMPTON STREET, LEFT INTO M13, LEFT INTO N3, LEFT INTO BEREA ROAD NORTH, INTO OLD DUTCH ROAD, BECOMING ALICE STREET, INTO RAI 22. FROM RANK 38, PROCEED ALONG ALICE STREET, INTO LEFT ALBERT STREET, LEFT INTO LORNE STREET, LEFT GREY STREET AND RANK.

12.2 2206L S2202C710052000 - DURBAN TO GREYTOWN

INBOUND

FROM APPROVED TAXI RANK ON ALICE STREET RANK 22, TURN RIGHT INTO GREY STREET, AND FROM APPROVED TAXI RANK 38 ON GREY STREET, PROCEED ALONG GREY STREET, TURN RIGHT INTO LEOPOLD STREET, INTO CANNONGATE ROAD, RIGHT INTO N3, PROCEED ALONG THE N3, AND ARRIVING AT OFF-RAMP INDICATING PIETERMARITZBURG, TURN RIGHT GREYTOWN ROAD, PROCEED ALONG GREYTOWN ROAD, INTO GREYTOWN

OUTBOUND

FROM GREYTOWN RANK, PROCEED ALONG GREYTOWN ROAD, LEFT INTO N3, PROCEED ALONG N3, LEFT M13, LEFT OLD MAIN ROAD, RIGHT CROMPTON STREET, LEFT M13, LEFT N3, LEFT BEREA ROAD NORTH, INTO OLD DUTCH ROAD, BECOMING ALICE STREET, INTO RANK 22, RANK 38, PROCEED ALONG ALICE STREET, LEFT ALBERT STREET, LEFT LORNE STREET, LEFT GREY STREET AND RANK.

12.3 21004B2206LS00052001 - DURBAN TO BULWER

FROM APPROVED TAXI RANK ON ALICE STREET RANK 22, TURN RIGHT INTO GREY STREET, AND FROM APPROVED TAXI RANK 38 ON GREY STREET PROCEED ALONG GREY STREET, TURN RIGHT INTO LEOPOLD STREET, INTO CANNONGATE ROAD, RIGHT INTO N3, ALONG THE N3, FROM THE N3 DRIVE ALONG THE ROAD TO BULWER.

FROM BULWER DRIVE ALONG TOWARDS THE N3, TURN RIGHT INTO N3, PROCEED ALONG N3, AND TURN LEFT OLD MAIN ROAD, RIGHT CROMPTON STREET, LEFT INTO M13, LEFT INTO N3, LEFT INTO BEREA ROAD NORTH, INTO OLD DUTCH ROAD, BECOMING ALICE STREET, INTO RANK 22, RANK 38, PROCEED ALONG ALICE STREET, LEFT INTO ALBERT STREET, LEFT INTO LORNE STREET, LEFT INTO GREY STREET AND RANK.



LGKZNG33-2022-NOV

REGION: ALL

Application Number: APP0146859

Applicant:
PILLAY TAXI COMPANY 3)

ID NO. 2021/348406/07 Association: ISIPINGO MOBENI TAXI ASSOCIATION

Existing Licence Holder: R PILLAY 5)

ID NO. 6212095145087

Type of application: NORMAL TRANSFER 7)

Vehicle Type: MINIBUS 9)

Region: NINGIZMU 1 11)

2) Gazette Number: LGKZNG33-2022-NOV

4) **Applicant Address:** 37 PARDY ROAD ISIPINGO ISIPINGO HILLS 4133

Existing Licence Holder Address: 37 PARDY ROAD 6)

ISIPINGO HILLS

Operating Licence Number: LGKZN1103001151 8)

1 X 13 (SEATED) + 0 (STANDING) 10)

12.1

2206LS2206LS00053499 - ISIPINGO TO MOBENI ISIPINGO TO MOBENI ISIPINGO TO MOBENI RANK 32 FROM APPROVED MUNICIPALI RANK 4 IN ISIPINGO NORTH ONTO OLD MAIN ROAD ISIPINGO, RIGHT ONTO OLD SOUTH COAST ROAD, RIGHT ONTO SOUTH COAST ROAD DIRECT TO APPROVED MUNICIPAL RANK 732? IN MOBENI DROPPING AND PICKING PASSENGERS AND RETURN.ALTERNATIVE ROUTE:1,2. FROM APPROVED MUNICIPAL RANK 7A? IN ISIPINGO NORTH ONTO OLD MAIN ROAD ISIPINGO RIGHT ONTO POROSPECTON ROAD, LEFT ONTO SOUTH COAST ROAD, DIRECT TO APPROVED MUNICIPAL RANK ?32? IN MOBENI DROPPING AND PICKING PASSENGERS AND RETURN.

12.2

2209WC2202JH00053500 - ISIPINGO TO CLAIRWOOD (HOSPITAL)
FROM APPROVED MUNICIPAL RANK A IN ISIPINGO NORTH ONTO OLD MAIN ROAD ISIPINGO, RIGHT ONTO PROSPECTON ROAD, LEFT ONTO SOUTH
COAST ROAD, LEFT ONTO PENDLE BURY ROAD, RIGHT ONTO LEICESTER, LEFT ONTO CROWE ROAD TO CLAIRWOOD HOSPITAL DROPPING AND PICKING PASSENGERS AND RETURN.



LGKZNG33-2022-NOV

REGION: ALL

Application Number: APP0146860 1)

3) Applicant: BB CELE ID NO. 7208235387083

Association: DURBAN & DISTRICT TAXI ASSOCIATION

Existing Licence Holder: NOT APPLICABLE **ID NO.** NOT APPLICABLE 5)

Type of application: NEW OPERATING LICENCE 7)

Vehicle Type: MINIBUS TAXI 9)

Region: DURBAN CENTRAL 11)

Gazette Number: LGKZNG33-2022-NOV 2)

4) **Applicant Address:** 1402 CATO CREST AVENUE MABLE RAY **NEWLANDS WEST** 4037

Existing Licence Holder Address: 6)

NOT APPLICABLE

Operating Licence Number: LKNKZN0113349 8)

1 X 9-16 (SEATED) + 0 (STANDING) 10)

12.1 2206LS22068T10051999 - DURBAN TO PIETERMARITZBURG

INBOUND

FROM APPROVED TAXI RANK ON ALICE STREET, TURN RIGHT INTO GREY STREET, AND FROM APPROVED TAXI RANK 38, GREY STREET, PROCEED ALONG GREY STREET, TURN RIGHT INTO LEOPOLD STREET, INTO CANNONGATE ROAD, RIGHT INTO N3, ALONG THE N3, AND ARRIVING AT OFF-RAMP INDICATING PIETERMARITZBURG, TURN LEFT INTO GREYTOWN ROAD, PROCEED UP UNTIL ARRIVING AT MARKET SQUARE ON CHURCH STREET AND RANK.

CONDITIONS

PASSENGERS TO BE DROPPED OFF ONLY AT DESIGNATED MINIBUS TAXI STOPPING AREA AND NO PICKING UP OF PASSENGERS IN THE PINETOWN AREA.

OUTBOUND

FROM MARKET SQUARE RANK, PROCEED ALONG CHURCH STREET, RIGHT INTO N3, PROCEED ALONG N3, LEFT M13, LEFT OLD MAIN ROAD, RIGHT CROMPTON STREET, LEFT INTO M13, LEFT INTO N3, LEFT INTO BEREA ROAD NORTH, INTO OLD DUTCH ROAD, BECOMING ALICE STREET, INTO RAI 22. FROM RANK 38, PROCEED ALONG ALICE STREET, INTO LEFT ALBERT STREET, LEFT INTO LORNE STREET, LEFT GREY STREET AND RANK.

12.2 2206L S2202C710052000 - DURBAN TO GREYTOWN

INBOUND

FROM APPROVED TAXI RANK ON ALICE STREET RANK 22, TURN RIGHT INTO GREY STREET, AND FROM APPROVED TAXI RANK 38 ON GREY STREET, PROCEED ALONG GREY STREET, TURN RIGHT INTO LEOPOLD STREET, INTO CANNONGATE ROAD, RIGHT INTO N3, PROCEED ALONG THE N3, AND ARRIVING AT OFF-RAMP INDICATING PIETERMARITZBURG, TURN RIGHT GREYTOWN ROAD, PROCEED ALONG GREYTOWN ROAD, INTO GREYTOWN

OUTBOUND

FROM GREYTOWN RANK, PROCEED ALONG GREYTOWN ROAD, LEFT INTO N3, PROCEED ALONG N3, LEFT M13, LEFT OLD MAIN ROAD, RIGHT CROMPTON STREET, LEFT M13, LEFT N3, LEFT BEREA ROAD NORTH, INTO OLD DUTCH ROAD, BECOMING ALICE STREET, INTO RANK 22, RANK 38, PROCEED ALONG ALICE STREET, LEFT ALBERT STREET, LEFT LORNE STREET, LEFT GREY STREET AND RANK.

12.3 21004B2206LS00052001 - DURBAN TO BULWER

FROM APPROVED TAXI RANK ON ALICE STREET RANK 22, TURN RIGHT INTO GREY STREET, AND FROM APPROVED TAXI RANK 38 ON GREY STREET PROCEED ALONG GREY STREET, TURN RIGHT INTO LEOPOLD STREET, INTO CANNONGATE ROAD, RIGHT INTO N3, ALONG THE N3, FROM THE N3 DRIVE ALONG THE ROAD TO BULWER.

FROM BULWER DRIVE ALONG TOWARDS THE N3, TURN RIGHT INTO N3, PROCEED ALONG N3, AND TURN LEFT OLD MAIN ROAD, RIGHT CROMPTON STREET, LEFT INTO M13, LEFT INTO N3, LEFT INTO BEREA ROAD NORTH, INTO OLD DUTCH ROAD, BECOMING ALICE STREET, INTO RANK 22, RANK 38, PROCEED ALONG ALICE STREET, LEFT INTO ALBERT STREET, LEFT INTO LORNE STREET, LEFT INTO GREY STREET AND RANK.



LGKZNG33-2022-NOV

REGION: ALL

Application Number: APP0145430

Applicant: NS KHUMALO 3) ID NO. 9001281003086 Association: NOT AVAILABLE

Existing Licence Holder: NOT APPLICABLE 5)

ID NO. NOT APPLICABLE

Type of application: NEW OPERATING LICENCE 7)

Vehicle Type: OTHER 9)

Region: ZULULAND 11)

2) Gazette Number: LGKZNG33-2022-NOV

4) Applicant Address: O BOX 21028 ULUNDI

Existing Licence Holder Address: NOT APPLICABLE 6)

Operating Licence Number: NOTAVAILABLE 8)

1 X 0 (SEATED) 10)

KZPRERC2892188 - SCHOLARS AND THEIR PERSONAL EFFECTS:
KHUMALO HOME, ULUNDI SECTION A21028 TO GABANGAYE P.P SCHOOL
FROM KHUMALO HOME, ULUNDI SECTION A21028, TURN LEFT AND THEN PROCEED TO PICK UP SEVEN LEARNERS FROM MNGUNI HOME THEN
PROCEED TO MBHOSHONGWENI AREA, PICK UP FOUR LEARNERS FROM DLAMINI HOME THEN PROCEED TO B SOUTH PICK UP TWO CHILDREN FROM
MANQELE HOME, PROCEED ON THE SAME ROAD AND PICK UP TWO CHILDREN FROM MDLETSHE HOME, TURN LEFT TO JOIN R66 AT THE ROBOT
PROCEED TO TURN RIGHT AND THEN RIGHT AGAIN, THEN PROCEED TO WALTER KHANYE STREET TO ULUNDI INDEPENDENT SCHOOL/ONDINI HIGH
SCHOOL AND DROP OFF THREE CHILDREN, TURN AROUND AND THEN PROCEED TO EMAGUDWINI TURN LEFT, THEN PROCEED TO KING SOLOMON
STREET TO MBHASOBHENI PRIMARY SCHOOL AND DROP OFF FOUR CHILDREN, ON THE SAME ROAD DROP OFF THREE CHILDREN AT PRINCE
DABULAMANZI PRIMARY SCHOOL, THEN TURN AROUND TO RE-JOIN R66, TURN RIGHT, THEN TURN LEFT PROCEED TO TURN LEFT AND THEN RIGHT
AND THEN PROCEED TO KING BHEKUZULU STREET TO MASIBUMBANE HIGH SCHOOL, DROP OFF TWO CHILDREN, THEN PROCEED TO WOMBE
STREET TO DROP OFF THREE CHILDREN AT GABANGAYE P.P SCHOOL. 12.1

IN THE AFTERNOON USE THE SAME ROUTE TO PICK UP THE CHILDREN FROM SCHOOL AND DROP THEM OFF AT HOME.

2)

4)

6)



GAZETTE

LGKZNG33-2022-NOV

REGION: ALL

Gazette Number: LGKZNG33-2022-NOV

Existing Licence Holder Address: NOT APPLICABLE

Application Number: APP0145431

Applicant: RN MBATHA 3) ID NO. 5907090715088
Association: NOT AVAILABLE

Existing Licence Holder: NOT APPLICABLE 5)

ID NO. NOT APPLICABLE

Type of application: NEW OPERATING LICENCE 7)

Vehicle Type: OTHER 9)

Operating Licence Number: NOTAVAILABLE 8)

ULUNDI

Applicant Address:

MBANGAYIYA AREA

1 X 0 (SEATED) 10)

Region: ZULULAND 11)

12.1

KZPRERC2892139 - SCHOLARS AND THEIR PERSONAL EFFECTS:
KWAMBATHA, MBANGAYIYA AREA TO PRINCE DABULAMANZI PRIMARY SCHOOL
STARTING POINT: KWAMBATHA, MBANGAYIYA AREA, TURN LEFT AT PRINCESS MAGOGO STREET, THEN PICK UP TWO CHILDREN FROM MSHOLOLO
HOME THEN TURN RIGHT PROCEED ON THE GRAVEL ROAD THEN TURN LEFT AND PROCEED TO BUTHELEZI HOME AT INGWEGWE STREET, PICK UP
FOUR CHILDREN THEN TURN LEFT AND PROCEED TO NGOBESE HOME AT MDLENEVU STREET, PICK UP TWO CHILDREN AND THEN PROCEED TO
NTOMBELA HOME, PICK UP ONE CHILD. TURN RIGHT TO JOIN FELAPHAKATHI STREET, AND THEN PROCEED TO SIBIYA HOME AND PICK UP THREE
CHILDREN, PROCEED AND THEN PICK UP TWO CHILDREN FROM ZWANE HOME, PROCEED ON THE SAME ROAD TO NGEMA HOME AND PICK UP ONE
CHILD THEN PROCEED TO TURN RIGHT ONTO R66 ROAD, PROCEEDING TO TURN LEFT ON THE ROBOTS THEN TURN RIGHT TO PROCEED WITH
WALTER KHANYE STREET, PROCEED TO DROP OFF EIGHT CHILDREN AT ULUNDI INDEPENDENT SCHOOL/ONDINI HIGH, TURN AROUND ON THE
SAME ROAD, PROCEED STRAIGHT PAST THE ROBOT, THEN PASSING EMAGUDWINI TURN LEFT AND PROCEED TO KING SOLOMON STREET TO
MBHASOBHENI PRIMARY SCHOOL AND DROP OFF TWO CHILDREN AND THEN ON THE SAME STREET AT PRINCE DABULAMANZI PRIMARY SCHOOL
DROP OFF FOUR CHILDREN.
IN THE AFTERNOON USE THE SAME ROUTE TO PICK UP THE CHILDREN FROM SCHOOL AND DROP THEM OFF AT HOME.

IN THE AFTERNOON USE THE SAME ROUTE TO PICK UP THE CHILDREN FROM SCHOOL AND DROP THEM OFF AT HOME.



LGKZNG33-2022-NOV

REGION: ALL

1) Application Number: APP0146884

3) Applicant: MM MCHUNU ID NO. 6801215408084

Association: ST WENDOLINS KLAARWATER TAXI OWNERS ASS.

5) Existing Licence Holder: NOT APPLICABLE

ID NO. NOT APPLICABLE

2) Gazette Number: LGKZNG33-2022-NOV

4) Applicant Address: 20859 MHLATHUZANE T/SHIP PINETOWN

6) Existing Licence Holder Address:

NOT APPLICABLE

7) Type of application: NEW OPERATING LICENCE

9) Vehicle Type: MINIBUS11) Region: DURBAN WEST

8) Operating Licence Number: NOTAVAILABLE

10) 1 X 14 (SEATED) + 0 (STANDING)

12.1 2206R621004R00048150 - ST WENDOLINS TO DURBAN

2.1 FROM APPROVED TAXI RANK IN ST WENDOLINS, TURN RIGHT INTO M1 (RICHMOND ROAD) TURN RIGHT INTO N3 TURN LEFT INTO OLD DUCHT ROAD, TURN RIGHT INTO MARKET ROAD, RIGHT INTO SERVICE ROAD BEHIND ENGLISH MARKET, RIGHT INTO WARWICK AVENUE RANK NO.107 AND RETURN.

2.2 FROM ST WENDOLINS TAXI RANK ALONG KLAARWATER ROAD TO KLAARWATER, TURN LEFT INTO M1 (RICHMOND ROAD) TURN RIGHT INTO N3
TURN LEFT INTO OLD DUTCH ROAD, JOINING ALICE STREET TURN RIGHT INTO SOLDIERS WAY, RIGHT INTO PINE STREET, TURN RIGHT INTO RUSSEL
STREET, TURN LEFT INTO LEOPOLD STREET, LEFT MARKET ROAD, RIGHT SERVICE ROAD TO ENGLISH MARKET, RIGHT INTO WARWICK AVENUE
RANK NO. 107 AND BACK TO KLAARWATER AND ST WENDOLINS TAXI RANK.

2.3 FROM ST WENDOLINS TAXI RANK ALONG KLAARWATER ROAD, DERMAT ROAD TO LUGANDA, TURN LEFT INTO INTAKE ROAD, TURN LEFT M1 TURN RIGHT INTO N3, TURN LEFT INTO OLD DUTCH ROAD, RIGHT MARKET ROAD, RIGHT SERVICE ROAD BEHIND ENGLISH MARKET, TURN LEFT INTO WARWICK PLACE PROCEED TO TAXI RANK NO.107 AND BACK TO LUGANDA AND ST WENDOLINS TAXI RANK.

2.4 FROM ST WENDOLINS TAXI RANK TO WELBEDATCH WEST INTO DERMAT ROAD TO LUGANDA TURN RIGHT INTO THORNTREE AVENUE JOINING SAVANNA DRIVE, TURN RIGHT INTO M1, TURN LEFT INTO HANS DETTMAN HIGHWAY (M34) INTO LIMPUS ROAD, LEFT INTO (M5) UNDERWOOD ROAD, TURN RIGHT INTO STAPLETON ROAD, TURN RIGHT M13, TURN LEFT INTO N3, TURN LEFT INTO OLD DUTCH ROAD, RIGHT MARKET ROAD, RIGHT SERVICE ROAD BEHIND ENGLISH MARKET, RIGHT INTO WARWICK AVENUE TAXI RANK NO.107 AND BACK TO WELBEDATCH WEST AND ST WENDOLINS TAXI RANK.

12.2 2206R621004R00048151 - ST WENDOLINS - DURBAN VIA JACOBS

FROM ST WENDOLINS TAXI RANK TO WELBEDATCH WEST INTO DERMAR ROAD TURN RIGHT INTO THORNTREE AVENUE JOINING SAVANNA DRIVE, TURN RIGHT INTO MI (HIGGINSON HIGHWAY), TURN LEFT INTO SOUTH COAST ROAD (R102) TURN LEFT INTO BARRIER LANE, TURN LEFT INTO QUALITY STREET, TURN RIGHT INTO WARWICK AVENUE TAXI RANK NO.107 WARWICK AVENUE AND RETURN TO ST WENDOLINS TAXI RANK.

12.3 2206R62206RK00051171 - ST WENDOLINS TO PINETOWN

FROM APPROVED TAXI RANK IN ST WENDOLINS TURN RIGHT INTO M1 (RICHMOND ROAD) TURN LEFT INTO ABBOT FRANCIS ROAD, TURN RIGHT INTO HOSPITAL ROAD, LEFT INTO MARIANHILL HOSPITAL TAXI RANK AND BACK INTO HOSPITAL ROAD, TURN LEFT INTO ABBOT FRANCIS ROAD, TURN LEFT INTO M1 (RICHMOND ROAD) TURN LEFT INTO WESTMEAD ROAD, TURN RIGHT INTO CIRCUIT ROAD, TURN RIGHT INTO CLARK ROAD, TURN RIGHT INTO ALDEXANDER ROAD, TURN LEFT INTO M1 (RICHMOND ROAD) BECOMING OLD MAIN ROAD, TURN RIGHT INTO ANDERSON ROAD STRAIGHT INTO ANDERSON TAXI RANK AND BACK TO ST WENDOLINS TAXI RANK.

FROM ST WENDOLINS TAXI RANK ALONG KLAARWATER ROAD TO KLAARWATER, TURN RIGHT INTO INTAKE ROAD, TURN LEFT INTO M1 (RICHMOND ROAD), TURN LEFT INTO ABBOT FRANCIS ROAD, TURN RIGHT INTO HOSPITAL ROAD, LEFT INTO MARIANHILL HOSPITAL TAXI RANK AND BACK INTO HOSPITAL ROAD, TURN LEFT INTO ABBOT FRANCIS ROAD, TURN LEFT INTO M1 (RICHMOND ROAD) TURN LEFT INTO WESTMEAD ROAD, TURN RIGHT INTO CIRCUIT ROAD, TURN RIGHT INTO CLARK ROAD, TURN RIGHT INTO ALEXANDER ROAD, TURN LEFT INTO M1 (RICHMOND ROAD) BECOMING OLD MAIN ROAD, TURN RIGHT INTO ANDERSON ROAD STRAIGHT INTO ANDERSON TAXI RANK AND BACK TO KLAARWATER TAXI RANK AND ST WENDOLINS TAXI RANK.

FROM ST WENDOLINS TAXI RANK INTO KLAARWATER ROAD, RIGHT INTO DERMAT ROAD TO LUGANDA, TURN LEFT INTO INTAKE ROAD, TURN LEFT INTO M1 (RICHMOND ROAD), TURN LEFT INTO ABBOT FRANCIS ROAD, TURN RIGHT INTO HOSPITAL ROAD, LEFT INTO MARIANHILL HOSPITAL TAXI RANK AND BACK INTO HOSPITAL ROAD, TURN LEFT INTO ABBOT FRANCIS ROAD, TURN LEFT INTO M1 (RICHMOND ROAD) TURN LEFT INTO WESTMEAD ROAD, TURN RIGHT INTO CIRCUIT ROAD, TURN RIGHT INTO CLARK ROAD, TURN RIGHT INTO ALEXANDER ROAD, TURN LEFT INTO M1 (RICHMOND ROAD) BECOMING OLD MAIN ROAD, TURN RIGHT INTO ANDERSON ROAD STRAIGHT INTO ANDERSON TAXI RANK AND BACK INTO LUGAND TAXI RANK KLAARWATER TAXI RANK AND ST WENDOLINS TAXI RANK.

FROM ST WENDOLINS TAXI RANK TO WELDEDATCH WEST INTO DERMAT ROAD TURN RIGHT TO THORNTREE AVENUE JOINING SAVANNA DRIVE, TURN LEFT INTO M1 (RICHMOND ROAD) TURN LEFT INTO ABBOT FRANCIS ROAD, TURN RIGHT INTO HOSPITAL ROAD, LEFT INTO MARIANHILL HOSPITAL TAXI RANK AND BACK INTO HOSPITAL ROAD, TURN LEFT INTO ABBOT FRANCIS ROAD, TURN LEFT INTO M1 (RICHMOND ROAD) TURN LEFT INTO WESTMEAD ROAD, TURN RIGHT INTO CIRCUIT ROAD, TURN RIGHT INTO CIRCUIT ROAD, TURN RIGHT INTO ALEXANDER ROAD, TURN LEFT INTO M1 (RICHMOND ROAD) BECOMING OLD MAIN ROAD.

12.4 2206R62209WC00048152 - ST WENDOLINS TO ISIPINGO

FROM ST WENDOLINS TAXI RANK TO WELBEDACTH WEST INTO DERMAT ROAD TURN RIGHT INTO THORNTREE AVENUE JOINING SAVANNA DRIVE, TURN RIGHT INTO M1 (HIGGINSON HIGHWAY), TURN LEFT INTO SOUTH COAST ROAD (R102) TURN LEFT INTO PRINCE MCWAYIZENI DRIVE, LEFT INTO OLD MAIN ROAD (M35), RIGHT ALEXANDER AVENUE INTO TAXI RANK AND BACK TO WELBEDATCH WEST AND ST WENDOLINS TAXI RANK.

12.5 KZNNRCBC601NS114471 - ST WENDOLINS TO RK KHAN HOSPITAL

BB FROM ST WENDOLINS TAXI RANK, LEFT TO M1, PICK UP PASSENGERS, RIGHT TO RANK 109 NEXT NEXT TO ST WENDOLINS TAXI RANK.



I GK7NG33-2022-NOV

REGION: ALL

Application Number: APP0146896 1)

Applicant:

R PARTHAB TRANSPORT CC 3)

ID NO. 2005/102072/23
Association: PIESANG RIVER TRANSPORT SERVICES

Existing Licence Holder: NOT APPLICABLE 5)

ID NO. NOT APPLICABLE

Gazette Number: LGKZNG33-2022-NOV 2)

4) Applicant Address: 49 PALM STREET **VERULAM**

Existing Licence Holder Address: 6)

NOT APPLICABLE

Type of application: NEW OPERATING LICENCE 7)

9) Vehicle Type: MINIBUS Region: GREATER NORTH 11)

8) Operating Licence Number: LGKZN1403001430

1 X 15 (SEATED) + 0 (STANDING) 10)

12.1 2206LS2206LS00054209 - UMDLOTI TO DURBAN

FROM APPROVED RANK ON M27 (PREVIOUSLY ROAD 96) AT CALTEX GARAGE, M27 TO AN

ON-RAMP M4 SOUTH, LEFT M4 SOUTH UMHLANGA ROCKS DRIVE, LIGHTHOUSE ROAD, LEFT TANNAGER WAY, LAGOON DRIVE, LIGHTHOUSE ROAD ON-RAMP M4 SOUTH TO DURBAN, RIGHT ORDINANCE ROAD, BECOMING LEOPOLD STREET, RIGHT WARWICK AVENUE, RIGHT ALICE STREET, RIGHT GREY STREET, PRINCE EDWARD STREET TAXI RANK AND RETURN, LEFT FIELD STREET, RIGHT OLD FORT ROAD, LEFT M4, HENCE ALONG THE SAME WAY IN THE REVERSE DIRECTION.

12.2 2206LS2206LS00054210 - WATERLOO TO DURBAN

A) FROM AN APPROVED RANK IN CROCODILE ROAD, BAT ROAD, WOODPECKER ROAD, STIFANOT ROAD 20214, PYTHON ROAD, WOODPECKER ROAD TO ROAD M27, M24 OFF RAMP SOUTH ALONG M4, INTO STANGER STREET, RIGHT INTO ORDINANCE ROAD, INTO LEOPOLD STREET, RIGHT INTO ALICE STREET, RIGHT INTO GREY STREET, LEFT INTO PRINCE EDWARD STREET TAXI RANK.

B) FROM APPROVED TAXI RANK MDENI ROAD, CROCODILE ROAD TO ROAD 20250, LOVISA ROAD, ROAD 20214, STIFANOT ROAD, ROAD 20114, LILLY ROAD 20113; LEMON ROAD 2028, CROCODILE ROAD, PLUM STREET 20108, ON M27 TO M4 OFF – RAMP SOUTH ALONG M4 TO FIRST ALTERNATIVE

UMHLANGA ROCKS OFF-RAMP LEFT UMHLANGA ROCKS DRIVE. BECOMING LIGHTHOUSE ROAD, TANNAGER WAY, LAGOON DRIVE, LIGHTHOUSE ROAD M4 SOUTH.

M4 OFF-RAMP TO LA LUCIA MALL, LEFT INTO LINK ROAD, LEFT ARMSTRONG AVENUE, AND TURN AROUND AT THE TAXI RANK ON ARMSTRONG AVENUE, RIGHT LINK ROAD, RIGHT RODGE ROAD TO M4 ON-RAMP ALONG M4 INTO STANGER STREET, RIGHT ORDINANCE ROAD, INTO LEOPOLD STREET, RIGHT INTO WARWICK AVENUE, RIGHT ALICE STREET, RIGHT GREY STREET, LEFT INTO PRINCE ALFRED STREET TAXI RANK

FROM PRINCE EDWARD STREET, LEFT INTO FIELD STREET, RIGHT INTO OLD FORT ROAD, LEFT INTO STANGER STREET INTO M4 AND PROCEED ALONG THE ALTERNATIVES SET OUT ABOVE IN REVERSE.

12.3 2206LS2206LS00054211 - WATERLOO TO VERULAM

> (A). FROM AN APPROVED TAXI RANK IN CROCODILE ROAD, BAT ROAD, WOODPECKER ROAD, STIFANAT ROAD 20214, PYTHON ROAD, WOODPECKER ROAD TO M27 ALONG M27 TO THE TAXI RANK IN IRELAND STREET AND RETURN ALONG THE SAME ROUTE.
>
> (B). FROM APPROVED TAXI RANK IN MDENI ROAD, CROCODILE ROAD, TO ROAD 20250, ROAD 2026, LOVISA ROAD, 2028, CROCODILE ROAD, PLUM STREET 20108, ON M27 ALONG M27 TO THE TAXI RANK IN IRELAND STREET AND RETURN ALONG THE SAME ROUTE.

FIRST ALTERNATIVE

FROM ANY OF THE ROUTES AS SET OUT IN PARAGRAPHS (A) AND (B) ALONG M27, TO LOTUS ROAD, TEMPLE VALLEY, GARLAND STREET, MOSS STREET, INTO IRELAND STREET TAXI RANK AND RETURN ALONG THE SAME ROUTE.

IRELAND TAXI RANK PROCEED TO SOUTH RIDGE, WATERLOO MPA WAYBRIDGE, M27 TO WATERLOO.

12.4 2206LS2206LS00054212 - WATERLOO TO PHOENIX PLAZA

> (A) FROM AN APPROVED TAXI RANK IN CROCODILE ROAD, BAT ROAD, WOODPECKER ROAD, STIFANAT ROAD 20214, PYTHON ROAD, WOODPECKER ROAD TO M27 TO M4 ON RAMP SOUTH TO R79 OTTAWA R102 TO PHOENIX HIGHWAY, PROCEED ALONG PHOENIX HIGHWAY TO PHOENIX PLAZA TAXI RANK AND RETURN ALONG THE SAME ROUTE.

> (B) FROM APPROVED TAXI RANK IN MDENI ROAD, CROCODILE ROAD, TO ROAD 2026, LOVISA ROAD 20214, STIFANAT ROAD, ROAD 20114, LILLY ROAD 20113, LEMON ROAD 2028, CROCODILE ROAD, PLUM STREET ON M27 TO M4 ON RAMP SOUTH TO R79, OTTAWA R102 TO PHOENIX HIGHWAY, PROCEED ALONG PHOENIX P1929 TAXI RANK AND RETURN ALONG THE SAME ROUTE.

12.5 2206LS2206LS00054213 - PIESANG TO KWAMASHU STATION

FROM RANK ON ROAD 108466 (NEW ROAD) LEFT INTO ITHENDELE DRIVE INTO NYALA ROAD, LEFT INTO SIBISI ROAD, RIGHT BHEJANE ROAD, RIGHT MALANDELA ROAD TO RANK AND RETURN ALONG THE SAME ROUTE.

12.6 2206LS2206LS00054214 - PIESANG TO DURBAN

> FROM RANK ROAD 108466 (NEW ROAD) LEFT DALMENY ROAD, LEFT NTUZUMA ACCESS ROAD BECOMING ROAD 102 UMNGENI ROAD, SOLDIERS WAY TO SOLDIERS WAY TAXI RÂNK, RIGHT ÍNTO FIELD STREET, LEFT INTO LEOPOLD STREET TO CENTENARY ROAD RANK.

> FROM RANK ROAD 108466 (NEW ROAD), LEFT DALMENY ROAD, LEFT NTUZUMA ACCESS ROAD RIGHT BECOMING R102, M25, RIGHT ALONG N2 TO N2 OFF RAMP WITH INANDA ROAD, LEFT M21 INANDA ROAD THROUGH SPRINGFIELD PARK, RIGHT NORTH COAST ROAD, BECOMING UMNGENI ROAD, RIGHT LEOPOLD STREET WARWICK AVENUE TO CENTENARY ROAD TAXI RANK. (NO PICKING UP OF PASSENGERS ALONG UMNGENI ROAD).

FROM RANK ROAD 108466 (NEW ROAD), LEFT DALMENY ROAD LEFT NTUZUMA ACCESS ROAD BECOMING ROAD 102 M25, RIGHT N2 ALONG N2 TO ITS OFF RAMPWITH M21 AND UMNGENI LEFT M19, INTO UMNGENI M19 CONNAUGHT BRIDGE, UMNGENI ROAD SOLDIERS WAY TAXI RANK, RIGHT INTO FIELD STREET, LEFT INTO LEOPOLD STREET, WARWICK AVENUE TO CENTENARY ROAD TAXI RANK.(NO PICKING UP OF PASSENGERS ALONG UMNGENI ROAD)



LGKZNG33-2022-NOV

REGION: ALL

Application Number: APP0146905 1)

Applicant: S NXUMALO ID NO. 6507245533086

3)

Association: CLERMONT AND KWADABEKA TAXI OWNERS ASS.

Existing Licence Holder: NOT APPLICABLE **ID NO.** NOT APPLICABLE 5)

Type of application: NEW OPERATING LICENCE 7)

Vehicle Type: MINIBUS 9)

Region: DURBAN WEST 11)

Gazette Number: LGKZNG33-2022-NOV 2)

4) **Applicant Address:** 468 MANELISI GROVE KWADABEKA

Existing Licence Holder Address: 6) NOT APPLICABLE

Operating Licence Number: NOTAVAILABLE 8)

1 X 15 (SEATED) + 0 (STANDING) 10)

12.1 21004R2206P900048120 - CLERMONT TO WESTMEAD

> FROM CLERMONT TAXI RANK TURN INTO CLERMONT ROAD JOIN POSSELT ROAD JOIN SHEPSTONE ROAD, TURN RIGHT INTO CROMPTON STREET, TURN RIGHT INTO LAUGHT STREET, TURN LEFT INTO GLENUGIE ROAD, TURN LEFT INTO OLD MAIN ROAD, JOIN RICHMOND ROAD, TURN RIGHT INTO TRAFFORD ROAD JOIN GOODWOOD ROAD, TURN LEFT INTO MAHOGANY ROAD A TO A DESIGNATED TAXI STOP AND RETURN ALONG THE SAME ROUTE TO CLERMONT TAXI RANK

> FROM CLERMONT TAXI RANK TURN RIGHT INTO CLERMONT ROAD JOIN POSSELT ROAD JOIN SHEPSTONE ROAD, TURN RIGHT INTO CROMPTON STREET, TURN RIGHT INTO LAUTH STREET, TURN LEFT INTO GLENUGIE ROAD, TURN RIGHT INTO OLD MAIN ROAD JOIN RICHMOND ROAD, TURN RIGHT INTO TRAFFORD ROAD JOIN HILLCLIMB ROAD TO MONZA TO A DESIGNATED TAXI STOP AND RETURN TO CLERMONT TAXI RANK ALONG THE SAME ROUTE

FROM CLERMONT TAXI RANK TURN RIGHT INTO CLERMONT ROAD JOIN POSSELT ROAD SHEPSTONE ROAD, TURN RIGHT INTO CROMPTON STREET, TURN RIGHT INTO LAUTH STREET, TURN LEFT INTO GLENUGIE ROAD TURN RIGHT INTO OLD MAIN ROAD JOIN RICHMOND ROAD, TURN RIGHT INTO ALEXANDER ROAD, TURN LEFT TO MALCOLM ROAD, TURN RIGHT INTO ALEXANDER ROAD, TURN LEFT TO MALCOLM ROAD, TURN LEFT INTO ALEXANDER ROAD TO A DESIGNATED TAXI STOP AND RETURN ALONG THE SAME ROUTE TO CLERMONT TAXI RANK.

12.2

21004R2206P900048121 - CONDITIONS
GENERAL CONDITIONS APPLICABLE TO ALL ROUTES:
1).PASSENGERS MAY BE PICKED UP AND/OR SET DOWN ONLY AT DESIGNATED TAXI RANKS OR TAXI STOPS, WHICH SHALL EXCLUDE BUS STOPS. 1). PASSENGERS MAY BE PICKED UP AND/OR SET DOWN ONLY AT DESIGNATED TAXT HAINS OR TAXTSTOPS, WHICH SHALL EXCLUDE BUS STOPS.
2) ON THE INBOUND TRIP TO DURBAN, NO PASSENGERS MAY BE PICKED UPEN ROUTE FROM ENTERING THE N3, UNTIL REACHING UNIVERSITY AVENUE TAXT RANK NO.231
3) ON THE TRIP TO MOLWENI WYEBANK, NO PASSENGERS MAY BE SET DOWN UNTIL REACHING M13.
4) ENTRY OR RANKING ON PRIVATE PROPERTY IS NOT PERMITTED WITHOUT THE WRITTEN PERMISSION OF THE LANDLORD, A COPY OF WHICH MUST BE SUPPLIED TO THE BOARD.
5) WITHOUT HAVING ENTERED INTO AN AGREEMENT WITH OTHER OPERATORS ON A COMMON ROUTE, AS CONTEMPLATED BY SECTION 88(2) OF

ACT 2000, THE PICKING UP OR SETTING OF PASSENGERS ON SUCH AGREEMENT MUST BE SUPPLIED TO THE BOARD.
6) AT RANKS, WHETHER ON-STREET OR OFF-STREET, ONLY THE TAXIS THAT CAN BE ACCOMADATED IN THE DEMARCATED AREA MAY OCCUPY THE RANK. EXCESS VEHICLES MUST HOLD ELSEWHERE.

RANK. EXCESS VEHICLES MUST HOLD ELSEWHERE.
7) RANK PERMITS OR LETTERS OF AUTHORITY MUST BE PRODUCED IN RESPECT OF ALL RANKS IN MUNICIPAL AREAS, IN PARTICULAR MAJOR
TOWNS AND CITIES AND IN PARTICULAR INTER-PROVINCIAL DESTINATIONS.
8) THE ALLOCATION OF ANY ROUTE OR PORTION OF ROUTE IS SUBJECT TO THE CONDITION THAT IT HAS BEEN APPROVED AND ALLOCATED IN
GOOD FAITH AND THAT SUCH ROUTE WILL BE INVALID SHOULD IT TRANSPIRE THAT THE ROUTE OR PORTION THERE OF WILL, OR HAS CAUSED
CONFLICT DUE TO IT HAVING BEEN APPROVED BASED ON INCORRECT OR FALSE INFORMATION SUPPLIED TO THE BOARD OR AS RESULT OF AN
ERROR.IN SUCH INSTANCE THE OPERATING LICENCE MUST BE RETURNED TO THE BOARD FOR CORRECTION.
9) THE VEHICLE MUST BE COVERED BY MOTOR VEHICLE INSURANCE AS WELL AS PERSONAL LIABILITY INSURANCE.

12.3 21004R2206RK00048118 - CLERMONT TO DURBAN

FROM CLERMONT TAXI RANK TURN RIGHT INTO CLERMONT ROAD, JOIN POSSELT ROAD, TURN LEFT INTO OTTO VOLEK ROAD JOIN STAPLETON ROAD, TURN RIGHT INTO M13 JOIN N3, WESTERN FREE WAY, TURN RIGHT INTO GREY STREET, TURN LEFT INTO WEST STREET, TURN LEFT INTO ALIWAL STREET, TURN LEFT INTO LEFT INTO FINE STREET, TURN RIGHT INTO RUSSELL STREET, TURN LEFT INTO LEOPOLD STREET, JOIN MARKET STREET, UNIVERSITY AVENUE TURN RIGHT INTO RANK NO.231 WARWICK AVENUE AND RETURN WITH WARWICK AVENUE, TURN LEFT INTO CANNONGATE ROAD ONTO N3 OFF RAMP AND USE SAME ROUTE TO CLERMONT TAXI RANK.

12.4 21004R2206RK00048119 - CLERMONT TO PINETOWN

> FROM CLERMONT TAXI RANK TURN RIGHT INTO CLERMONT ROAD JOIN POSSELT ROAD JOIN SHEPSTONE ROAD. TURN RIGHT INTO CROMPTON STREET, TURN RIGHT INTO UNION LANE, TURN LEFT INTO GLENUGIE ROAD JOIN MOODIE STREET, TURN RIGHT INTO HILL STREET INTO HILL STREET TAXI RANK.

FROM HILL STREET TURN LEFT INTO MOODIE STREET JOIN GLENUGIE ROAD, TURN RIGHT INTO LAUTH STREET, TURN LEFT INTO CROMPTON STREET, TURN LEFT INTO SHEPSTONE ROAD JOIN POSSELT ROAD JOIN CLERMONT ROAD TURN RIGHT INTO NORTH ROAD TO CLERMONT TAXI

12.5 2206LS2206P900050254 - DURBAN TO WESTVILLE PRISON

> FROM UNIVERSITY AVENUE TAXI RANK INTO WARWICK AVENUE, LEFT INTO CANNONGATE ROAD, INTO WESTERN FREEWAY (N3) LEFT INTO OFF-RAMP TO SPINE ROAD ALONG SPINE ROAD, RIGHT INTO SPINE ROAD EXT. LEADING TO THE WESTVILLE PRISON. FROM WESTVILLE PRISON TURN LEFT INTO SPINE ROAD, TURN TO N3, JOIN WESTERN FREE WAY, TURN RIGHT TO MARKET STREET, UNIVERSITY AVENUE TURN RIGHT TO RANK NO.231 WARWICK AVENUE

12.6 2206LS2206RK00050252 - DURBAN TO PINETOWN

FROM RANK NO. 231 TAKING CANNONGATE ROAD OFF-RAMP, JOIN N3, TO JOIN M13 TO JOIN UNDERWOOD ROAD TURN INTO CAVERSHAME TURN LEFT INTO RAILWAY STREET TURN LEFT INTO HILL STREET AND INTO HILL STREET TAXI RANK AND RETURN ALONG THE SAME ROUTE IN REVERSE

12.7 2206PB21004R00048115 - CLERMONT TO DURBAN

FROM CLERMONT TAXI RANK TURN RIGHT INTO CLERMONT ROAD TURN LEFT INTO OTTO VOLEK ROAD JOIN STAPLETON ROAD, TURN RIGHT INTO M13 JOIN N3, WESTERN FREE WAY TURN RIGHT INTO GREY STREET TURN LEFT INTO WEST STREET TURN LEFT INTO ALIWAL STREET TURN LEFT INTO PINE STREET, TURN RIGHT INTO RUSSEL STREET, TURN LEFT INTO LEOPOLD, JOIN MARKET STREET, UNIVERSITY AVENUE TURN RIGHT INTO RANK NO. 231 WARWICK AVENUE AND RETURN WITH WARWICK AVENUE TURN LEFT INTO CANNONGATE ROAD INTO N3 OFF RAMP AND USE SAME ROUTE TO CLERMONT TAXI RANK.



LGKZNG33-2022-NOV

REGION: ALL

12.8 2206PB2206R400048117 - CLERMONT TO WESTMEAD

FROM CLERMONT TAXI RANK TURN RIGHT INTO CLERMONT ROAD JOIN POSSELT ROAD SHEPSTONE ROAD, TURN RIGHT INTO CROMPTON STREET TURN RIGHT INTO LAUGHT STREET TURN LEFT INTO GLENUGIE ROAD, TURN LEFT INTO OLD MAIN ROAD, JOIN RICHMOND ROAD, TURN RIGHT INTO TRAFFORD ROAD JOIN GOODWOOD ROAD, TURN LEFT INTO MAHOGANY ROAD A TO A DESIGNATED TAXI STOP AND RETURN ALONG THE SAME ROUTE TO CLERMONT TAXI RANK. (II)CLERMONT TO WESTMEAD/ METROFILE AND RETURN FROM CLERMONT TAXI RANK TURN RIGHT INTO CLERMONT ROAD JOIN POSSELT ROAD JOIN SHEPSTONE ROAD TURN RIGHT INTO CROMPTON STREET TURN RIGHT INTO LAUGHT STREET TURN LEFT INTO GLENUGIE ROAD TURN RIGHT INTO OLD MAIN ROAD JOIN RICHMOND ROAD TURN RIGHT INTO TRAFFORD ROAD JOIN HILLCLIMB ROAD TO MONZA ROAD TO A DESIGNATED TAXI STOP AND RETURN TO CLERMONT TAXI RANK ALONG THE SAME ROUTE. (III) CLERMONT TO WESTMEAD/BAKERY AND RETURN FROM CLERMONT TAXI RANK TURN RIGHT INTO CLERMONT ROAD JOIN POSSELT ROAD JOIN SHEPSTONE ROAD TURN RIGHT INTO CROMPTON STREET TURN RIGHT INTO LAUGHT STREET TURN LEFT INTO GLENUGIE ROAD TURN RIGHT INTO OLD MAIN ROAD JOIN RICHMOND ROAD TURN RIGHT INTO ALEXANDER ROAD TURN LEFT TO MALCOLM ROAD TURN RIGHT INTO CIRCUIT ROAD TURN RIGHT INTO CLERMONT TAXI RANK.

2206PB2206RK00048116 - CLERMONT TO PINETOWN 12.9

FROM CLERMONT TAXI RANK TURN RIGHT INTO CLERMONT ROAD JOIN POSSELT ROAD JOIN SHEPSTONE ROAD, TURN RIGHT INTO CROMPTON STREET, TURN RIGHT INTO UNION LANE, TURN LEFT INTO GLENUGIE ROAD JOIN MOODIE, TURN RIGHT INTO HILL STREET INTO HILL STREET TAXI RANK AND RETURN WITH HILL STREET TURN LEFT INTO MOODIE STREET JOIN GLENUGIE ROAD TURN RIGHT INTO LAUGHT STREET, TURN LEFT INTO CROMPTON STREET, TURN LEFT INTO SHEPSTONE ROAD JOIN POLSSELT ROAD CLERMONT ROAD JOIN CLERMONT ROAD TURN RIGHT INTO NORTH TO CLERMONT TAXI RANK

12.10 2206PC21004R00048108 - KWADABEKA TO DURBAN

FROM KWADABEKA A TAXI RANK, PASSING KK HOSTEL TURN LEFT INTO NORTH ROAD, TURN RIGHT INTO 3RD AVENUE JOIN DINKELMAN ROAD, JOINING OTTO VOLEK ROAD, JOIN STAPLETON ROAD, JOIN M13, JOIN N3 TURN RIGHT INTO SUSTERN FREEWAY, TURN RIGHT INTO GREY STREET TURN LEFT INTO WEST STREET, TURN LEFT INTO ALIWAL STREET, TURN LEFT INTO PINE STREET, TURN RIGHT INTO RUSSEL STREET, TURN LEFT INTO LEFT INTO WEST STREET, TURN LEFT INTO ALIWAL STREET, TURN LEFT INTO PINE STREET, TURN RIGHT INTO RUSSEL STREET, TURN LEFT INTO LEFT INTO CANNONGATE ROAD ALONG N3 OFF RAMP AND USING THE SAME ROUTE IN THE OPPOSITE DIRECTION AND PROCEED TO KWA-DABEKA "A" TAXI RANK

12.11 2206PC21004R00048109 - KWADABEKA A TO DURBAN

FROM KWADABEKA A TAXI RANK, PASSING KK HOSTEL TURN LEFT INTO NORTH ROAD, TURN RIGHT INTO 3RD AVENUE JOIN DINKELMAN ROAD, JOINING OTTO VOLEK ROAD, JOIN STAPLETON ROAD, JOIN M13, JOIN N3 TURN RIGHT INTO WESTERN FREEWAY, TURN RIGHT INTO GREY STREET TURN LEFT INTO WEST STREET, TURN LEFT INTO ALIWAL STREET TURN LEFT INTO PINE STREET, TURN RIGHT INTO RUSSEL STREET, TURN LEFT INTO LEFT INTO LEOPOLD STREET, TO CITY MARKET, UNIVERSITY AVENUE TURN RIGHT INTO RANK NO. 231 WARWICK AVENUE AND RETURN WITH WARWICK AVENUE TURN LEFT INTO CANNONGATE ROAD ALONG N3 OFF RAMP AND USING THE SAME ROUTE IN THE OPPOSITE DIRECTION AND PROCEED TO

12.12 2206PC21004R00048111 - KWADABEKA D TO DURBAN

FROM KWA-DABEKA D TAXI RANK, PASSING KWA-DABEKA CLINIC TURN RIGHT INTO NORTH ROAD TURN RIGHT INTO 3RD AVENUE JOIN DINKELMAN ROAD, JOIN OTTO VOLEK ROAD JOIN STAPLETON ROAD, TURN LEFT TO M13 JOIN WESTERN FREE WAY, TURN RIGHT INTO GREY STREET TURN LEFT INTO WEST STREET TURN LEFT INTO ALIWAL STREET TURN LEFT INTO PINE STREET, TURN RIGHT INTO RUSSEL STREET TURN LEFT INTO LEOPOLD STREET TURN RIGHT INTO CANNONGATE VINIVERSITY AVENUE TURN RIGHT INTO RANK NO.231 WARWICK AVENUE AND RETURN WITH WARWICK AVENUE TURN LEFT INTO CANNONGATE ROAD ALONG N3 OFF RAMP AND USING THE SAME ROUTE IN THE OPPOSITE DIRECTION AND PROCEED TO KWA-DABEKA "D" TAXI RANK

2206PC21004R00048112 - KWADABEKA KK HOSTEL TO DURBAN 12.13

FROM KK TAXI RANK TURN LEFT INTO NORTH ROAD TURN RIGHT INTO 12TH STREET JOIN DINKELMAN ROAD OTTO VOLEK ROAD JOIN STAPLETON ROAD TURN RIGHT INTO M13 JOIN N3 TURN RIGHT INTO WESTERN FREEWAY, TURN RIGHT INTO GREY STREET TURN LEFT INTO WEST STREET TURN LEFT INTO ALIWAY STREET TURN LEFT INTO PINE STREET, TURN RIGHT INTO RUSSEL STREET, TURN LEFT INTO LEOPOLD STREET, TO CITY MARKET, UNIVERSITY AVENUE TURN RIGHT INTO RANK NO 231/ WARPHICK AVENUE AND RETURN AND RETURN WITH WARPHICK AVENUE TURNING LEFT INTO CANNONGATE ROAD ALONG N3 OFF RAMP AND USING THE SAME ROUTE PROCEEDING TO KK HOSTEL TAXI RANK.

12.14 2206PC2206LS00050241 - KWADABEKA D TO DUBBAN

FROM KWADABEKA D TAXI RANK, PASSING KWADABEKA CLINIC TURN RIGHT INTO NORTH ROAD, TURN RIGHT INTO 3RD AVENUE, JOIN DINKLEMAN ROAD, JOIN OTTO VOLEK ROAD, JOIN STAPLETON ROAD, TURN LEFT TO M13, JOIN N3, WESTERN FREE WAY, TURN RIGHT INTO GREY STREET, TURN LEFT INTO WEST STREET, TURN LEFT INTO ALIWAL STREET, TURN LEFT INTO PINE STREET, TURN RIGHT INTO RUSSEL STREET, TURN LEFT INTO LEOPOLD STREET, TURN RIGHT INTO CITY MARKET, UNIVERSITY AVENUE, TURN RIGHT INTO RANK NO. 231 WARWICK AVENUE AND RETURN WITH WARWICK AVENUE, TURN RIGHT INTO CANNONGATE ROAD ALONG N3 OFF RAMP AND USING THE SAME ROUTE IN THE OPPOSITE DIRECTION AND PROCEED TO KWADABEKA D TAXI RANK

12.15 2206PC2206LS00050243 - KK HOSTEL TO DUBBAN

FROM KK TAXI RANK TURN LEFT INTO NORTH ROAD, TURN RIGHT INTO 12TH STREET JOIN DINKELMAN ROAD JOIN OTTO VOLEK ROAD, JOIN STAPLETON ROAD, TURN RIGHT INTO M13 JOIN N3, TURN RIGHT INTO WESTERN FREEWAY, TURN RIGHT INTO GREY STREET, TURN LEFT INTO WEST STREET, TURN LEFT INTO AILWAL STREET, TURN LEFT INTO PINE STREET, TURN RIGHT INTO RUSSEL STREET, TURN LEFT INTO LEOPOLD STREET, TO CITY MARKET, UNIVERSITY AVENUE, TURN RIGHT INTO RANK NO. 231/ WARWICK AVENUE AND RETURN WITH WARWICK AVENUE TURNING LEFT INTO CANNONGATE ROAD ALONG N3 OFF RAMP AND USING THE SAME ROUTE PROCEEDING TO KK HOSTEL TAXI RANK

2206PC2206R400048114 - KWADABEKA KK TO WESTMEAD

FROM KK TAXI RANK TURN LEFT INTO NORTH ROAD, TURN RIGHT INTO 12TH STREET, JOIN DINKELMAN ROAD TURN RIGHT INTO SHEPSTONE ROAD TURN LEFT INTO CROMPTON STREET TURN RIGHT INTO LAUTH STREET TURN LEFT INTO GLENUGIE ROAD TURN RIGHT INTO OLD MAIN ROAD, RICHMOND ROAD TURN RIGHT INTO TRAFFORD STREET JOIN GOODWOOD ROAD TURN LEFT INTO MAHOGANY ROAD TO A DESIGNATED TAXI STOP AND RETURN ALONG THE SAME ROUTE TO KK TAXI RANK. (11) KK TO WESTMEAD / METROFILE FROM KK TAXI RANK TURN LEFT INTO NORTH ROAD TURN RIGHT INTO 12TH STREET JOIN DINKELMAN ROAD TURN RIGHT INTO SHEPSTONE ROAD TURN RIGHT INTO CROMPTON STREET TURN RIGHT INTO LAUGHT STREET TURN LEFT INTO GLENUGIE ROAD TURN RIGHT INTO OLD MAIN ROAD RICHMOND ROAD TURN RIGHT INTO TRAFFORD STREET JOIN HILLCLIMB ROAD TO MONZA ROAD TO A DESIGNATED TAXI STOP AND RETURN ALONG THE SAME ROUTE TO KK TAXI RANK. (111) KK TO SHEPSTONE ROAD TURN RIGHT INTO CROMPTON STREET TURN RIGHT INTO LAUGHT ROAD, TURN RIGHT INTO GLENUGIE ROAD, TURN RIGHT INTO OLD MAIN ROAD TURN RIGHT INTO CROMPTON STREET TURN RIGHT INTO LAUGHT ROAD, TURN LEFT INTO GLENUGIE ROAD, TURN RIGHT INTO OLD MAIN ROAD RICHMOND ROAD TURN RIGHT INTO ALEXANDE ROAD, TURN LEFT INTO MALCOM ROAD TURN RIGHT INTO CIRCUIT ROAD TURN RIGHT INTO CLARK ROAD TURN RIGHT INTO ALEXANDER ROAD, TURN LEFT INTO MALCOM ROAD TURN RIGHT INTO CIRCUIT ROAD TURN RIGHT INTO CLARK ROAD TURN LEFT INTO ALEXANDER ROAD TO A DESIGNATED TAXI STOP AND RETURN ALONG THE SAME ROUTE TO KK TAXI RANK.

12.17 2206PC2206RK00048107 - KWADABEKA TO PINETOWN

FROM KWADABEKA A TAXI RANK, PASSING KK HOSTEL TURN LEFT INTO NORTH ROAD, TURN LEFT INTO 3RD AVENUE, JOINING DINKELMAN ROAD, FHOM KWADABEKA A TAXI HANN, PASSING NA RUSTEL TURIN LEFT INTO NORTH ROAD, TOTAL ELTTING SHA AVERGE, SOMME BRINGER STATES S.,
TURN RIGHT INTO SHEPSTONE ROAD, TURN RIGHT INTO CROMPTON STREET, TURN RIGHT INTO UNION LANE, TURN LEFT INTO GLENUGIE ROAD
JOINING MOODIE STREET, TURN LEFT INTO HILL STREET, INTO HILL STREET TAXI RANK AND RETURN WITH HILL STREET, TURN LEFT INTO MOODIE
STREET JOIN STREET JOIN GLENUGIE ROAD TURN RIGHT INTO LAUTH STREET, TURN LEFT INTO CROMPTON STREET, TURN LEFT INTO SHEPSTONE ROAD TURN RIGHT INTO DINKELMAN ROAD TURN LEFT INTO NORTH ROAD, AND PROCEED TO KWA-DABEKA "A" TAXI RANK.



LGKZNG33-2022-NOV

REGION: ALL

| 12.18 | 2206PC2206RK00048110 - KWADABEKA TO PINETOWN

FROM KWA-DABEKA D TAXI RANK. PASSING KWA-DABEKA CLINIC TURN RIGHT INTO NORTH ROAD, TURN RIGHT INTO 3RD AVENUE JOIN DINKELMAN ROAD, TURN RIGHT INTO SHEPSTONE ROAD, TURN RIGHT CROMPTON STREET, TURN RIGHT INTO UNION LANE, TURN LEFT INTO GLENUGIE ROAD JOIN MOODIE STREET, TURN RIGHT INTO HILL STREET, TURN LEFT INTO MOODIE STREET JOIN GLENUGIE ROAD, TURN RIGHT INTO LAUTH STREET, TURN LEFT INTO CROMPTON STREET, TURN LEFT INTO SHEPTONE ROAD, TURN RIGHT INTO LAUTH STREET, TURN LEFT INTO CROMPTON STREET, TURN LEFT INTO SHEPTONE ROAD, TURN RIGHT INTO DINKELMAN ROAD, TURN LEFT INTO 1ST AVENUE LEFT INTO NORTH ROAD AND PROCEED TO KWA-DABEKA "D" TAXI RANK.

12.19 2206PC2206RK00048113 - KWADABEKA KK HOSTEL TO PINETOWN

FROM KK RANK TURN LEFT INTO NORTH ROAD TURN RIGHT INTO 12TH STREET JOIN DINKELMAN ROAD TURN RIGHT INTO SHEPSTONE ROAD TURN RIGHT INTO CROMPTON STREET TURN RIGHT INTO UNION LANE TURN LEFT INTO GLENUGIE ROAD JOIN MOODIE STREET TURN LEFT INTO HILL STREET INTO HILL STREET TAXI RANK AND RETURN WITH HILL STREET TURN LEFT INTO MOODIE STREET JOIN GLENUGIE ROAD TURN RIGHT INTO LAUTH STREET TURN LEFT INTO CROMPTON STREET TURN LEFT INTO SHEPSTONE ROAD TURN RIGHT INTO DUNKELMAN ROAD TURN RIGHT INTO 1ST AVENUE TURN LEFT INTO NORTH ROAD TURN RIGHT INTO AND INTO KK TAXI RANK.

12.20 2206PC2206RK00050236 - KWADABEKA A TO PINETOWN

FROM KWADABEKA A TAXI RANK, PASSING KK HOSTEL TURN LEFT INTO NORTH ROAD, TURN LEFT INTO 3RD AVENUE JOINING DINKELMAN ROAD, TURN RIGHT INTO SHEPSTONE ROAD, TURN RIGHT INTO CROMPTON STREET, TURN RIGHT INTO UNION LANE, TURN LEFT INTO GLENUGIE ROAD JOINING MOODIE STREET, TURN LEFT INTO HILL STREET, INTO HILL STREET TAXI RANK AND RETURN WITH HILL STREET, TURN LEFT INTO MOODIE STREET JOIN GLENUGIE ROAD TURN RIGHT INTO LAUTH STREET, TURN LEFT INTO CROMPTON STREET, TURN LEFT INTO SHEPSTONE ROAD TURN RIGHT INTO DINKELMAN ROAD TURN LEFT INTO NORTH ROAD, AND PROCEED TO KWA-DABEKA A TAXI RANK.

12.21 2206PC2206RK00050238 - KWADABEKA D TO PINETOWN

FROM KWA DABEKA, D TAXI RANK, PASSING KWA- DABEKA CLINIC TURN RIGHT INTO NORTH ROAD, TURN RIGHT INTO 3RD AVENUE JOIN DINKELMAN ROAD, TURN RIGHT INTO SHEPSTONE ROAD, TURN RIGHT INTO CROMPTON STREET, TURN RIGHT INTO UNION LANE, TURN LEFT INTO GLENUGIE ROAD JOIN MOODIE STREET, TURN RIGHT INTO HILL STREET, TURN LEFT INTO HILL TAXI RANK AND RETURN WITH HILL STREET, TURN LEFT INTO MOODIE STREET, JOIN GLENUGIE ROAD, TURN RIGHT INTO LAUTH STREET, TURN LEFT INTO CROMPTON STREET, TURN LEFT INTO SHEPSTONE ROAD, TURN RIGHT INTO DINKELMAN ROAD, TURN LEFT INTO 1ST AVENUE, LEFT INTO NORTH ROAD AND PROCEED TO KWA DABEKA "D" TAXI RANK.

12.22 2206PC2206RK00050246 - KK HOSTEL TO PINETOWN

FROM KK RANK TURN LEFT INTO NORTH ROAD, TURN RIGHT INTO 12TH STREET, JOIN DINKELMAN ROAD, TURN RIGHT INTO SHEPSTONE ROAD, TURN RIGHT INTO CROMPTON STREET, TURN RIGHT INTO UNION LANE, TURN LEFT INTO GLENUGIE ROAD, JOIN MOODIE STREET, TURN LEFT INTO HILL STREET INTO HILL STREET TAXI RANK AND RETURN WITH HILL STREET, TURN LEFT INTO MOODIE STREET, JOIN GLENUGIE ROAD, TURN RIGHT INTO LAUTH STREET, TURN LEFT INTO CROMPTON STREET, TURN LEFT INTO SHEPSTONE ROAD, TURN RIGHT INTO DINKELMAN ROAD, TURN RIGHT INTO AND INTO KE TAXI RANK.

12.23 2206PC2206RK00050247 - KK HOSTEL TO WESTMEAD

FROM KK TAXI RANK TURN LEFT INTO NORTH ROAD, TURN RIGHT INTO 12TH STREET, JOIN DINKELMAN ROAD, TURN RIGHT INTO SHEPSTONE ROAD, TURN LEFT INTO CROMPTON STREET, TURN RIGHT INTO LAUTH STREET, TURN LEFT INTO GLENUGIE ROAD, TURN RIGHT INTO OLD MAIN ROAD, RICHMOND ROAD, TURN RIGHT INTO TRAFFORD STREET, JOIN GOODWOOD ROAD, TURN LEFT INTO MAHOGANY ROAD TO A DESIGNATED TAXI STOP AND RETURN ALONG THE SAME ROUTE TO KK TAXI RANK.

FROM KK TAXI RANK TURN LEFT INTO NORTH ROAD, TURN RIGHT INTO 12TH STREET JOIN DINKELMAN ROAD, TURN RIGHT INTO SHEPSTONE ROAD, TURN RIGHT INTO CROMPTON STREET, TURN RIGHT INTO LAUGHT STREET, TURN LEFT INTO GLENUGIE ROAD, TURN RIGHT INTO OLD MAIN ROAD, RICHMOND ROAD, TURN RIGHT INTO TRAFFORD STREET JOIN HILLCLIMB ROAD, TO MONZA ROAD TO A DESIGNATED TAXI STOP, AND RETURN ALONG THE SAME ROUTE TO KK TAXI RANK.

FROM KK TAXI RANK TURN LEFT INTO NORTH ROAD, TURN RIGHT INTO 3RD AVENUE JOIN DINKELMAN ROAD, TURN RIGHT INTO SHEPSTONE ROAD, TURN RIGHT INTO CROMPTON STREET, TURN RIGHT INTO LAUGHT ROAD, TURN LEFT INTO GLENUGIE ROAD, TURN RIGHT INTO OLD MAIN ROAD, RICHMOND ROAD, TURN RIGHT INTO ALEXANDER ROAD, TURN LEFT INTO MALCOM ROAD, TURN RIGHT INTO CIRCUIT ROAD, TURN RIGHT INTO CLARK ROAD, TURN LEFT UNTO ALEXANDER ROAD TO A DESIGNATED TAXI STOP, AND RETURN ALONG THE SAME ROUTE TO KK TAXI RANK.

2)

4)

6)



GAZETTE

LGKZNG33-2022-NOV

REGION: ALL

Application Number: APP0146910 1)

3) Applicant: F MBHELE ID NO. 5306295541086

Association: CLERMONT AND KWADABEKA TAXI OWNERS ASS.

Existing Licence Holder: NOT APPLICABLE 5)

ID NO. NOT APPLICABLE

Type of application: NEW OPERATING LICENCE 7)

Vehicle Type: MINIBUS TAXI 9)

Region: DURBAN WEST 11)

8) Operating Licence Number: LKNKZN0123547

Existing Licence Holder Address: NOT APPLICABLE

Gazette Number: LGKZNG33-2022-NOV

1 X 9-16 (SEATED) + 0 (STANDING) 10)

Applicant Address:

NEW GERMANY

12.1 2206PC21004R00048109 - KWADABEKA A TO DURBAN

> FROM KWADABEKA A TAXI RANK, PASSING KK HOSTEL TURN LEFT INTO NORTH ROAD, TURN RIGHT INTO 3RD AVENUE JOIN DINKELMAN ROAD, JOINING OTTO VOLEK ROAD, JOIN STAPLETON ROAD, JOIN M13, JOIN N3 TURN RIGHT INTO WESTERN FREEWAY, TURN RIGHT INTO GREY STREET TURN LEFT INTO WEST STREET, TURN LEFT INTO ALIWAL STREET, TURN LEFT INTO PINE STREET, TURN RIGHT INTO RUSSEL STREET, TURN LEFT INTO LEFT INTO PINE STREET, TURN RIGHT INTO RUSSEL STREET, TURN LEFT INTO LEFT INTO LEFT INTO LEFT INTO LEFT INTO CANNONGATE ROAD ALONG N3 OFF RAMP AND USING THE SAME ROUTE IN THE OPPOSITE DIRECTION AND PROCEED TO KWA-DABEKA "A" TAXI RANK.

12.2 21004R2206RK00048118 - CLERMONT TO DURBAN

> FROM CLERMONT TAXI RANK TURN RIGHT INTO CLERMONT ROAD, JOIN POSSELT ROAD, TURN LEFT INTO OTTO VOLEK ROAD JOIN STAPLETON ROAD, TURN RIGHT INTO M13 JOIN N3, WESTERN FREE WAY, TURN RIGHT INTO GREY STREET, TURN LEFT INTO WEST STREET, TURN LEFT INTO ALIWAL STREET, TURN LEFT INTO PRIE STREET, TURN RIGHT INTO RUSSELL STREET, TURN LEFT INTO LEOPOLD STREET, JOIN MARKET STREET, UNIVERSITY AVENUE TURN RIGHT INTO RANK NO.231 WARWICK AVENUE AND RETURN WITH WARWICK AVENUE, TURN LEFT INTO CANNONGATE ROAD ONTO N3 OFF RAMP AND USE SAME ROUTE TO CLERMONT TAXI RANK

12.3 21004R2206RK00048119 - CLERMONT TO PINETOWN

FROM CLERMONT TAXI RANK TURN RIGHT INTO CLERMONT ROAD JOIN POSSELT ROAD JOIN SHEPSTONE ROAD, TURN RIGHT INTO CROMPTON STREET, TURN RIGHT INTO UNION LANE, TURN LEFT INTO GLENUGIE ROAD JOIN MOODIE STREET, TURN RIGHT INTO HILL STREET INTO HILL STREET TAXI RANK.

RETURN

FROM HILL STREET TURN LEET INTO MOODIE STREET JOIN GLENLIGIE ROAD. TURN RIGHT INTO LAUTH STREET. TURN LEET INTO CROMPTON STREET, TURN LEFT INTO SHEPSTONE ROAD JOIN POSSELT ROAD JOIN CLERMONT ROAD TURN RIGHT INTO NORTH ROAD TO CLERMONT TAXI

12.4 21004R2206P900048120 - CLERMONT TO WESTMEAD

> FROM CLERMONT TAXI RANK TURN INTO CLERMONT ROAD JOIN POSSELT ROAD JOIN SHEPSTONE ROAD, TURN RIGHT INTO CROMPTON STREET, TURN RIGHT INTO LAUGHT STREET, TURN LEFT INTO GLENUGIE ROAD, TURN LEFT INTO OLD MAIN ROAD, JOIN RICHMOND ROAD, TURN RIGHT INTO TRAFFORD ROAD JOIN GOODWOOD ROAD, TURN LEFT INTO MAHOGANY ROAD A TO A DESIGNATED TAXI STOP AND RETURN ALONG THE SAME ROUTE TO CLERMONT TAXI BANK.

> FROM CLERMONT TAXI RANK TURN RIGHT INTO CLERMONT ROAD JOIN POSSELT ROAD JOIN SHEPSTONE ROAD, TURN RIGHT INTO CROMPTON STREET, TURN RIGHT INTO LAUTH STREET, TURN LEFT INTO GLENUGIE ROAD, TURN RIGHT INTO OLD MAIN ROAD JOIN RICHMOND ROAD, TURN RIGHT INTO TRAFFORD ROAD JOIN HILLCLIMB ROAD TO MONZA TO A DESIGNATED TAXI STOP AND RETURN TO CLERMONT TAXI RANK ALONG THE

FROM CLERMONT TAXI RANK TURN RIGHT INTO CLERMONT ROAD JOIN POSSELT ROAD SHEPSTONE ROAD, TURN RIGHT INTO CROMPTON STREET, TURN RIGHT INTO LAUTH STREET, TURN LEFT INTO GLENUGIE ROAD TURN RIGHT INTO OLD MAIN ROAD JOIN RICHMOND ROAD, TURN RIGHT INTO ALEXANDER ROAD, TURN LEFT TO MALCOLM ROAD, TURN LIGHT INTO CIRCUIT ROAD, TURN RIGHT INTO CLARK ROAD, TURN LEFT INTO ALEXANDER ROAD TO A DESIGNATED TAXI STOP AND RETURN ALONG THE SAME ROUTE TO CLERMONT TAXI RANK.

12.5 21004R2206P900048121 - CONDITIONS

GENERAL CONDITIONS APPLICABLE TO ALL ROUTES:

1).PASSENGERS MAY BE PICKED UP AND/OR SET DOWN ONLY AT DESIGNATED TAXI RANKS OR TAXI STOPS, WHICH SHALL EXCLUDE BUS STOPS.

2) ON THE INBOUND TRIP TO DURBAN, NO PASSENGERS MAY BE PICKED UPEN ROUTE FROM ENTERING THE N3, UNTIL REACHING UNIVERSITY **AVENUE TAXI BANK NO.231**

3) ON THE TRIP TO MOLWENI WYEBANK, NO PASSENGERS MAY BE SET DOWN UNTIL REACHING M13. 4) ENTRY OR RANKING ON PRIVATE PROPERTY IS NOT PERMITTED WITHOUT THE WRITTEN PERMISSION OF THE LANDLORD, A COPY OF WHICH

4) ENTRY OR HANKING ON PRIVATE PROPERTY IS NOT PERMITTED WITHOUT THE WRITTEN PERMISSION OF THE LANDLORD, A COPY OF WHICH MUST BE SUPPLIED TO THE BOARD.
5) WITHOUT HAVING ENTERED INTO AN AGREEMENT WITH OTHER OPERATORS ON A COMMON ROUTE, AS CONTEMPLATED BY SECTION 88(2) OF ACT 2000, THE PICKING UP OR SETTING OF PASSENGERS ON SUCH AGREEMENT MUST BE SUPPLIED TO THE BOARD.
6) AT RANKS, WHETHER ON-STREET OR OFF-STREET, ONLY THE TAXIS THAT CAN BE ACCOMADATED IN THE DEMARCATED AREA MAY OCCUPY THE RANK. EXCESS VEHICLES MUST HOLD ELSEWHERE.
7) RANK PERMITS OR LETTERS OF AUTHORITY MUST BE PRODUCED IN RESPECT OF ALL RANKS IN MUNICIPAL AREAS, IN PARTICULAR MAJOR TOWNS AND CITIES AND IN PARTICULAR INTER-PROVINCIAL DESTINATIONS.

TOWNS AND CITIES AND IN PARTICULAR IN IER-PROVINCIAL DESTINATIONS.

8) THE ALLOCATION OF ANY ROUTE OR PORTION OF ROUTE IS SUBJECT TO THE CONDITION THAT IT HAS BEEN APPROVED AND ALLOCATED IN GOOD FAITH AND THAT SUCH ROUTE WILL BE INVALID SHOULD IT TRANSPIRE THAT THE ROUTE OR PORTION THERE OF WILL, OR HAS CAUSED CONFLICT DUE TO IT HAVING BEEN APPROVED BASED ON INCORRECT OR FALSE INFORMATION SUPPLIED TO THE BOARD OR AS RESULT OF AN ERROR. IN SUCH INSTANCE THE OPERATING LICENCE MUST BE RETURNED TO THE BOARD FOR CORRECTION.

9) THE VEHICLE MUST BE COVERED BY MOTOR VEHICLE INSURANCE AS WELL AS PERSONAL LIABILITY INSURANCE.

12.6 2206RK2206RK00050231 - CHARTER SERVICE

FROM CLERMONT TAXI RANK WITHIN THE PROVINCE OF KZN ONLY.NO PICKING OR SETTING DOWN OF PASSENGERS EN ROUTE.

12.7 2206PC2206RK00050236 - KWADABEKA A TO PINETOWN

> FROM KWADABEKA A TAXI RANK. PASSING KK HOSTEL TURN LEET INTO NORTH ROAD. TURN LEET INTO 3RD AVENUE JOINING DINKELMAN ROAD. TURN RIGHT INTO SHEPSTONE ROAD, TURN RIGHT INTO CROMPTON STREET, TURN RIGHT INTO UNION LANE, TURN LEFT INTO GLENUGIE ROAD
> JOINING MOODIE STREET, TURN LEFT INTO HILL STREET, INTO MOODIE
> STREET JOIN GLENUGIE ROAD TURN RIGHT INTO LAUTH STREET, TURN LEFT INTO MOODIE
> STREET JOIN GLENUGIE ROAD TURN RIGHT INTO LAUTH STREET, TURN LEFT INTO CROMPTON STREET, TURN LEFT INTO SHEPSTONE ROAD TURN RIGHT INTO DINKELMAN ROAD TURN LEFT INTO NORTH ROAD, AND PROCEED TO KWA-DABEKA A TAXI RANK.



LGKZNG33-2022-NOV

REGION: ALL

12.8 2206PC2206RK00050238 - KWADABEKA D TO PINETOWN

FROM KWA DABEKA, D TAXI RANK, PASSING KWA- DABEKA CLINIC TURN RIGHT INTO NORTH ROAD, TURN RIGHT INTO 3RD AVENUE JOIN DINKELMAN ROAD, TURN RIGHT INTO SHEPSTONE ROAD, TURN RIGHT INTO CROMPTON STREET, TURN RIGHT INTO UNION LANE, TURN LEFT INTO GLENUGIE ROAD JOIN MOODIE STREET, TURN RIGHT INTO HILL STREET, INTO HILL TAXI RANK AND RETURN WITH HILL STREET, TURN LEFT INTO MOODIE STREET JOIN GLENUGIE ROAD, TURN RIGHT INTO LAUTH STREET, TURN LEFT INTO CROMPTON STREET, TURN LEFT INTO SHEPSTONE ROAD, TURN RIGHT INTO DINKELMAN ROAD, TURN LEFT INTO 1ST AVENUE, LEFT INTO NORTH ROAD AND PROCEED TO KWA DABEKA "D" TAXI RANK.

12.9 2206PC2206LS00050241 - KWADABEKA D TO DURBAN

FROM KWADABEKA D TAXI RANK, PASSING KWADABEKA CLINIC TURN RIGHT INTO NORTH ROAD, TURN RIGHT INTO 3RD AVENUE, JOIN DINKLEMAN ROAD, JOIN OTTO VOLEK ROAD, JOIN STAPLETON ROAD, TURN LEFT TO M13, JOIN N3, WESTERN FREE WAY, TURN RIGHT INTO GREY STREET, TURN LEFT INTO WEST STREET, TURN LEFT INTO ALIWAL STREET, TURN LEFT INTO PINE STREET, TURN RIGHT INTO RUSSEL STREET, TURN LEFT INTO LEOPOLD STREET, TURN RIGHT INTO CITY MARKET, UNIVERSITY AVENUE, TURN RIGHT INTO RANK NO. 231 WARWICK AVENUE AND RETURN WITH WARWICK AVENUE, TURN LEFT INTO CANNONGATE ROAD ALONG N3 OFF RAMP AND USING THE SAME ROUTE IN THE OPPOSITE DIRECTION AND PROCEED TO KWADABEKA D TAXI RANK.

12.10 2206PC2206LS00050243 - KK HOSTEL TO DURBAN

FROM KK TAXI RANK TURN LEFT INTO NORTH ROAD, TURN RIGHT INTO 12TH STREET JOIN DINKELMAN ROAD JOIN OTTO VOLEK ROAD, JOIN STAPLETON ROAD, TURN RIGHT INTO MI3 JOIN N3, TURN RIGHT INTO WESTERN FREEWAY, TURN RIGHT INTO GREY STREET, TURN LEFT INTO WEST STREET, TURN LEFT INTO AILWAL STREET, TURN LEFT INTO PINE STREET, TURN RIGHT INTO RUSSEL STREET, TURN LEFT INTO LEOPOLD STREET, TO CITY MARKET, UNIVERSITY AVENUE, TURN RIGHT INTO RANK NO. 231/ WARWICK AVENUE AND RETURN WITH WARWICK AVENUE AUTON RIGHT INTO CANNONGATE ROAD ALONG N3 OFF RAMP AND USING THE SAME ROUTE PROCEEDING TO KK HOSTEL TAXI RANK.

12.11 2206PC2206RK00050246 - KK HOSTEL TO PINETOWN

FROM KK RANK TURN LEFT INTO NORTH ROAD, TURN RIGHT INTO 12TH STREET, JOIN DINKELMAN ROAD, TURN RIGHT INTO SHEPSTONE ROAD, TURN RIGHT INTO CROMPTON STREET, TURN RIGHT INTO HILL STREET INTO GLENUGIE ROAD, JOIN MOODIE STREET, TURN LEFT INTO HILL STREET INTO HILL STREET TAXI RANK AND RETURN WITH HILL STREET, TURN LEFT INTO MOODIE STREET, JOIN GLENUGIE ROAD, TURN RIGHT INTO LAUTH STREET, TURN LEFT INTO CROMPTON STREET, TURN LEFT INTO SHEPSTONE ROAD, TURN RIGHT INTO DINKELMAN ROAD, TURN RIGHT INTO 1ST AVENUE, TURN LEFT INTO NORTH ROAD, TURN RIGHT INTO AND INTO KK TAXI RANK.

12.12 | 2206PC2206RK00050247 - KK HOSTEL TO WESTMEAD

FROM KK TAXI RANK TURN LEFT INTO NORTH ROAD, TURN RIGHT INTO 12TH STREET, JOIN DINKELMAN ROAD, TURN RIGHT INTO SHEPSTONE ROAD, TURN LEFT INTO CROMPTON STREET, TURN RIGHT INTO LAUTH STREET, TURN LEFT INTO GLENUGIE ROAD, TURN RIGHT INTO OLD MAIN ROAD, RICHMOND ROAD, TURN RIGHT INTO TRAFFORD STREET, JOIN GOODWOOD ROAD, TURN LEFT INTO MAHOGANY ROAD TO A DESIGNATED TAXI STOP AND RETURN ALONG THE SAME ROUTE TO KK TAXI RANK.

FROM KK TAXI RANK TURN LEFT INTO NORTH ROAD, TURN RIGHT INTO 12TH STREET JOIN DINKELMAN
ROAD, TURN RIGHT INTO SHEPSTONE ROAD, TURN RIGHT INTO CROMPTON STREET, TURN RIGHT INTO LAUGHT STREET, TURN LEFT INTO
GLENUGIE ROAD, TURN RIGHT INTO OLD MAIN ROAD, RICHMOND ROAD, TURN RIGHT INTO TRAFFORD STREET JOIN HILLCLIMB ROAD, TO MONZA
ROAD TO A DESIGNATED TAXI STOP, AND RETURN ALONG THE SAME ROUTE TO KK TAXI RANK.

FROM KK TAXI RANK TURN LEFT INTO NORTH ROAD, TURN RIGHT INTO 3RD AVENUE JOIN DINKELMAN ROAD, TURN RIGHT INTO SHEPSTONE ROAD, TURN RIGHT INTO CROMPTON STREET, TURN RIGHT INTO LAUGHT ROAD, TURN LEFT INTO GLENUGIE ROAD, TURN RIGHT INTO OLD MAIN ROAD, RICHMOND ROAD, TURN RIGHT INTO ALEXANDER ROAD, TURN LEFT INTO MALCOM ROAD, TURN RIGHT INTO CIRCUIT ROAD, TURN RIGHT INTO CLARK ROAD, TURN LEFT UNTO ALEXANDER ROAD TO A DESIGNATED TAXI STOP, AND RETURN ALONG THE SAME ROUTE TO KK TAXI RANK.

3)



GAZETTE

LGKZNG33-2022-NOV

REGION: ALL

Application Number: APP0146912

Applicant: DJ MAPHUMULO ID NO. 5912155726087

Association: THUTHUKANI TAXI OWNERS ASSOCIATION

Existing Licence Holder: NOT APPLICABLE 5)

ID NO. NOT APPLICABLE

Type of application: NEW OPERATING LICENCE 7)

Vehicle Type: MINIBUS TAXI 9) Region: GREATER NORTH 11)

Gazette Number: LGKZNG33-2022-NOV 2)

4) **Applicant Address:** 120166 OSINDISWENI AREA **VERULAM**

Existing Licence Holder Address: 6)

NOT APPLICABLE

8) Operating Licence Number: LKNKZN0145709

1 X 9-16 (SEATED) + 0 (STANDING) 10)

12.1

2206LS2206LS00053203 - VERULAM TO NDWEDWE COURT:
FROM POINT A IRELAND STREET TAXI RANK IN VERULAM TURNING RIGHT AT THE ROBOT TO TODD STREET, LOADING AND OFF-LOADING, PROCEED TO P98 LOADING AND OFF-LOADING TURN RIGHT TO P713 LOADING AND OFF-LOADING TURNING RIGHT TO D1515 LOADING AND OFF-LOADING, PROCEED TO NTAPHUKA PRIMARY SCHOOL POINT B, FROM NTAPHUKA PRIMARY, TURN RIGHT TO D1651, TURN RIGHT TO D1649 LOADING AND OFF-LOADING AND OFF-LOADING TO PEACH NDODEMBI PRIMARY SCHOOL AND RETURN TO POINT B NTAPHUKA PRIMARY SCHOOL LOADING AND OFF-LOADING, FROM POINT B NTAPHUKA, TURN LEFT TO D1515 LOADING AND OFF-LOADING, PROCEED TO REACH P713, TURN RIGHT LOADING AND OFF-LOADING, PROCEED THROUGH P713 TO REACH P100 NAD TURN LEFT ON P100 LOADING AND OFF-LOADING, PROCEED TO REACH POINT C NDWEDWE MAGISTRATE COURT AND RETURN ON THE SAME ROUTE LOADING AND OFF-LOADING TO REACH POINT A IRELAND STREET TAXI RANK IN VERULAM.

2206LS2206LS00053204 - VERULAM TO BUFFELSDRAAI: 12.2

FROM IRELAND STREET TAXI RANK TURN RIGHT AT THE ROBOT TO TODD STREET, LOADING AND OFF-LOADING, TURN LEFT TO OAKLANDS DRIVE LOADING, TURN RIGHT TO WESTBROOK DRIVE, LOADING AND OFF-LOADING, PROCEED TO FIREWOOD ROAD LOADING AND OFF-LOADING, TURN RIGHT TO REDCLIFFE DRIVE LOADING AND OFF-LOADING, TURN LEFT SPORTS WAY, RIGHT OAK DRIVE, RIGHT REDCLIFFE DRIVE LEFT TO P521 LOADING AND OFF-LOADING, PROCEED STRAIGHT TO REACH P93 AND RETURN ON THE SAME ROUTE LOADING AND OFF-LOADING TO REACH POINT A IRELAND STREET TAXI RANK IN VERULAM.

12.3

2206LS2206LS00053206 - NGONWENI/THUBALETHU TO VERULAM:
FROM IRELAND STREET TAXI RANK IN VERULAM TURN RIGHT AT THE ROBOT TO TODD STREET, LOADING AND OFF-LOADING, PROCEED TO P98
LOADING AN OFF-LOADING PASS OSINDISWENI HOSPITAL, PROCEED PASS THUMBELA PRIMARY SCHOOL WITH P98 TURN RIGHT D33 PROCEED TO REACH P100 AND TURN RIGHT P100 LOADING AND OFF-LOADING, PROCEED WITH P100 TO REACH THUBALETHU HIGH SCHOOL, TURN AROUND AT THUBELETHU ON THE SAME ROUTE LOADING AND OFF-LOADING TO IRELAND STREET TAXI RANK IN VERULAM.

2206LS2206LS00053207 - VERULAM TO HAZELMERE DAM: 12.4

22005220053200520052007 - VENDLAW TO HAZELMENE DAM.
FROM IRELAND STREET TAXI RANK TURN LEFT AT THE ROBOT TO MOSS STREET, LOADING AND OFF-LOADING, TURN RIGHT TO SHALMAR ROAD/P79
PROCEED TO P100 LOADING AND OFF-LOADING TURN LEFT TO P530 AND PROCEED TO P239 LOADING AND OFF-LOADING UNTIL YOU REACH THE
DAMS GATE AND RETURN BACK ON THE SAME ROUTE LOADING AND OFF-LOADING TO REACH IRELAND STREET TAXI RANK.



LGKZNG33-2022-NOV

REGION: ALL

Gazette Number: LGKZNG33-2022-NOV

Existing Licence Holder Address: NOT APPLICABLE

1 X 9-16 (SEATED) + 0 (STANDING)

Applicant Address:

NEW GERMANY

1) Application Number: APP0146913

3) Applicant: F MBHELE ID NO. 5306295541086

Association: CLERMONT AND KWADABEKA TAXI OWNERS ASS.

5) Existing Licence Holder: NOT APPLICABLE

ID NO. NOT APPLICABLE

7) Type of application: NEW OPERATING LICENCE 8) Operating Licence Number: LKNKZN0120508

9) Vehicle Type: MINIBUS TAXI

11) Region: DURBAN WEST

12.1 2206PC2206RK00048107 - KWADABEKA TO PINETOWN

FROM KWADABEKA A TAXI RANK, PASSING KK HOSTEL TURN LEFT INTO NORTH ROAD, TURN LEFT INTO 3RD AVENUE, JOINING DINKELMAN ROAD, TURN RIGHT INTO SHEPSTONE ROAD, TURN RIGHT INTO CROMPTON STREET, TURN RIGHT INTO UNION LANE, TURN LEFT INTO GLENUGIE ROAD JOINING MOODIE STREET, TURN LEFT INTO HILL STREET, INTO HILL STREET TAXI RANK AND RETURN WITH HILL STREET, TURN MOODIE STREET JOIN GLENUGIE ROAD TURN RIGHT INTO LAUTH STREET, TURN LEFT INTO CROMPTON STREET, TURN LEFT INTO SHEPSTONE ROAD TURN RIGHT INTO DINKELMAN ROAD TURN LEFT INTO NORTH ROAD, AND PROCEED TO KWA-DABEKA "A" TAXI RANK.

2)

4)

6)

10)

12.2 2206PC21004R00048108 - KWADABEKA TO DURBAN

FROM KWADABEKA A TAXI RANK, PASSING KK HOSTEL TURN LEFT INTO NORTH ROAD, TURN RIGHT INTO 3RD AVENUE JOIN DINKELMAN ROAD, JOINING OTTO VOLEK ROAD, JOIN STAPLETON ROAD, JOIN M13, JOIN N3 TURN RIGHT INTO WESTERN FREEWAY, TURN RIGHT INTO GREY STREET TURN LEFT INTO WEST STREET, TURN LEFT INTO WEST STREET, TURN LEFT INTO LEOPOLD STREET, TO CITY MARKET, UNIVERSITY AVENUE TURN RIGHT INTO RANK NO. 231 WARWICK AVENUE AND RETURN WITH WARWICK AVENUE TURN LEFT INTO CANNONGATE ROAD ALONG N3 OFF RAMP AND USING THE SAME ROUTE IN THE OPPOSITE DIRECTION AND PROCEED TO KWA-DABEKA "A" TAXI RANK.

12.3 2206PC21004R00048109 - KWADABEKA A TO DURBAN

FROM KWADABEKA A TAXI RANK, PASSING KK HOSTEL TURN LEFT INTO NORTH ROAD, TURN RIGHT INTO 3RD AVENUE JOIN DINKELMAN ROAD, JOINING OTTO VOLEK ROAD, JOIN STAPLETON ROAD, JOIN M13, JOIN N3 TURN RIGHT INTO WESTERN FREEWAY, TURN RIGHT INTO GREY STREET TURN LEFT INTO WEST STREET, TURN LEFT INTO HEST STREET, TURN LEFT INTO LEFT INTO WEST STREET, TURN LEFT INTO LEFT INTO LEOPOLD STREET, TO CITY MARKET, UNIVERSITY AVENUE TURN RIGHT INTO RANK NO. 231 WARWICK AVENUE AND RETURN WITH WARWICK AVENUE TURN LEFT INTO CANNONGATE ROAD ALONG N3 OFF RAMP AND USING THE SAME ROUTE IN THE OPPOSITE DIRECTION AND PROCEED TO KWA-DABEKA "A" TAXI RANK.

12.4 2206PC2206RK00048110 - KWADABEKA TO PINETOWN

FROM KWA-DABEKA D TAXI RANK. PASSING KWA-DABEKA CLINIC TURN RIGHT INTO NORTH ROAD, TURN RIGHT INTO 3RD AVENUE JOIN DINKELMAN ROAD, TURN RIGHT INTO SHEPSTONE ROAD, TURN RIGHT CROMPTON STREET, TURN RIGHT INTO UNION LANE, TURN LEFT INTO GLENUGIE ROAD JOIN MOODIE STREET, TURN RIGHT INTO HILL STREET, TURN LEFT INTO MOODIE STREET JOIN GLENUGIE ROAD, TURN RIGHT INTO LAUTH STREET, TURN LEFT INTO CROMPTON STREET, TURN LEFT INTO SHEPTONE ROAD, TURN RIGHT INTO LAUTH STREET, TURN LEFT INTO STREET, TURN LEFT INTO SHEPTONE ROAD, TURN RIGHT INTO STREET TURN LEFT INTO STREET, TURN LEFT INTO STREET, TURN LEFT INTO SHEPTONE ROAD, TURN RIGHT INTO STREET STR

12.5 2206PC21004R00048111 - KWADABEKA D TO DURBAN

FROM KWA-DABEKA D TAXI RANK, PASSING KWA-DABEKA CLINIC TURN RIGHT INTO NORTH ROAD TURN RIGHT INTO 3RD AVENUE JOIN DINKELMAN ROAD, JOIN OTTO VOLEK ROAD JOIN STAPLETON ROAD, TURN LEFT TO M13 JOIN WESTERN FREE WAY, TURN RIGHT INTO GREY STREET TURN LEFT INTO WEST STREET TURN LEFT INTO ALIWAL STREET TURN LEFT INTO PINE STREET, TURN RIGHT INTO RUSSEL STREET TURN LEFT INTO LEOPOLD STREET TURN RIGHT INTO CITY MARKET UNIVERSITY AVENUE TURN RIGHT INTO RANK NO.231 WARWICK AVENUE AND RETURN WITH WARWICK AVENUE TURN LEFT INTO CANNONGATE ROAD ALONG N3 OFF RAMP AND USING THE SAME ROUTE IN THE OPPOSITE DIRECTION AND PROCEED TO KWA-DABEKA "D" TAXI RANK.

12.6 2206PC21004R00048112 - KWADABEKA KK HOSTEL TO DURBAN

FROM KK TAXI RANK TURN LEFT INTO NORTH ROAD TURN RIGHT INTO 12TH STREET JOIN DINKELMAN ROAD OTTO VOLEK ROAD JOIN STAPLETON ROAD TURN RIGHT INTO M13 JOIN N3 TURN RIGHT INTO WEST STREET TURN LEFT INTO WEST STREET TURN LEFT TURN LEFT INTO WEST STREET TURN LEFT INTO LIVY STREET TURN LEFT INTO PARK NO.231/ TURN RIGHT INTO RISSEL STREET, TURN LEFT INTO LEOPOLD STREET, TO CITY MARKET, UNIVERSITY AVENUE TURN RIGHT INTO RANK NO.231/ WARWICK AVENUE AND RETURN AND RETURN WITH WARWICK AVENUE TURNING LEFT INTO CANNONGATE ROAD ALONG N3 OFF RAMP AND USING THE SAME ROUTE PROCEEDING TO KK HOSTEL TAXI RANK.

12.7 2206PC2206RK00048113 - KWADABEKA KK HOSTEL TO PINETOWN

FROM KK RANK TURN LEFT INTO NORTH ROAD TURN RIGHT INTO 12TH STREET JOIN DINKELMAN ROAD TURN RIGHT INTO SHEPSTONE ROAD TURN RIGHT INTO CROMPTON STREET TURN RIGHT INTO UNION LANE TURN LEFT INTO GLENUGIE ROAD JOIN MOODIE STREET TURN LEFT INTO HILL STREET INTO HILL STREET TANK AND RETURN WITH HILL STREET TURN LEFT INTO MOODIE STREET JOIN GLENUGIE ROAD TURN RIGHT INTO LAUTH STREET TURN LEFT INTO SHEPSTONE ROAD TURN RIGHT INTO DUNKELMAN ROAD TURN RIGHT INTO 1ST AVENUE TURN LEFT INTO NORTH ROAD TURN RIGHT INTO AND INTO KK TAXI RANK.

12.8 2206PC2206R400048114 - KWADABEKA KK TO WESTMEAD

FROM KK TAXI RANK TURN LEFT INTO NORTH ROAD, TURN RIGHT INTO 12TH STREET, JOIN DINKELMAN ROAD TURN RIGHT INTO SHEPSTONE ROAD TURN LEFT INTO CROMPTON STREET TURN RIGHT INTO LAUTH STREET TURN LEFT INTO GLENUGIE ROAD TURN RIGHT INTO OLD MAIN ROAD, RICHMOND ROAD TURN RIGHT INTO TRAFFORD STREET JOIN GOODWOOD ROAD TURN LEFT INTO MAHOGANY ROAD TO A DESIGNATED TAXI STOP AND RETURN ALONG THE SAME ROUTE TO KK TAXI RANK. (11) KK TO WESTMEAD / METROFILE FROM KK TAXI RANK TURN LEFT INTO NORTH ROAD TURN RIGHT INTO 12TH STREET JOIN DINKELMAN ROAD TURN RIGHT INTO SHEPSTONE ROAD TURN RIGHT INTO CROMPTON STREET TURN RIGHT INTO LAUGHT STREET TURN LEFT INTO GLENUGIE ROAD TURN RIGHT INTO OLD MAIN ROAD RICHMOND ROAD TURN RIGHT INTO TRAFFORD STREET JOIN HILLCLIMB ROAD TO MONZA ROAD TO A DESIGNATED TAXI STOP AND RETTURN ALONG THE SAME ROUTE TO KK TAXI RANK. (111) KK TO WESTMEAD / BAKERYFROM KK TAXI RANK TURN LEFT INTO NORTH ROAD, TURN RIGHT INTO 3RD AVENUE JOIN DINKELMAN ROAD TURN RIGHT INTO SHEPSTONE ROAD TURN RIGHT INTO CROMPTON STREET TURN RIGHT INTO LAUGHT ROAD, TURN LEFT INTO GLENUGIE ROAD, TURN RIGHT INTO OLD MAIN ROAD TURN RIGHT INTO CIRCUIT ROAD TURN RIGHT INTO CLARK ROAD TURN RIGHT INTO CIRCUIT ROAD TURN RIGHT INTO CLARK ROAD TURN RIGHT INTO CIRCUIT ROAD TURN RIGHT INTO CLARK ROAD TURN LEFT INTO ALEXANDE ROAD. TURN LEFT INTO MALCOM ROAD TURN RIGHT INTO CIRCUIT ROAD TURN RIGHT INTO CLARK ROAD TURN LEFT INTO ALEXANDER ROAD TO A DESIGNATED TAXI STOP AND RETURN ALONG THE SAME ROUTE TO KK TAXI RANK.



LGKZNG33-2022-NOV

REGION: ALL

12.9 2206PB21004R00048115 - CLERMONT TO DURBAN

FROM CLERMONT TAXI RANK TURN RIGHT INTO CLERMONT ROAD TURN LEFT INTO OTTO VOLEK ROAD JOIN STAPLETON ROAD. TURN RIGHT INTO M13 JOIN N3, WESTERN FREE WAY TURN RIGHT INTO GREY STREET TURN LEFT INTO WEST STREET TURN LEFT INTO ALIWAL STREET TURN LEFT INTO PINE STREET, TURN RIGHT INTO RUSSEL STREET, TURN LEFT INTO LEOPOLD, JOIN MARKET STREET, UNIVERSITY AVENUE TURN RIGHT INTO RANK NO. 231 WARWICK AVENUE AND RETURN WITH WARWICK AVENUE TURN LEFT INTO CANNONGATE ROAD INTO N3 OFF RAMP AND USE SAME ROUTE TO CLERMONT TAXI RANK.

2206PB2206RK00048116 - CLERMONT TO PINETOWN 12.10

FROM CLERMONT TAXI RANK TURN RIGHT INTO CLERMONT ROAD JOIN POSSELT ROAD JOIN SHEPSTONE ROAD, TURN RIGHT INTO CROMPTON STREET, TURN RIGHT INTO UNION LANE, TURN LEFT INTO GLENUGIE ROAD JOIN MOODIE, TURN RIGHT INTO HILL STREET INTO HILL STREET TAXI RANK AND RETURN WITH HILL STREET TURN LEFT INTO MOODIE STREET JOIN GLENUGIE ROAD TURN RIGHT INTO LAUGHT STREET, TURN LEFT INTO CROMPTON STREET, TURN LEFT INTO SHEPSTONE ROAD JOIN POLSSELT ROAD CLERMONT ROAD JOIN CLERMONT ROAD TURN RIGHT INTO NORTH TO CLERMONT TAXI RANK

12.11 2206PB2206R400048117 - CLERMONT TO WESTMEAD

FROM CLERMONT TAXI RANK TURN RIGHT INTO CLERMONT ROAD JOIN POSSELT ROAD SHEPSTONE ROAD. TURN RIGHT INTO CROMPTON STREET TURN RIGHT INTO LAUGHT STREET TURN LEFT INTO GLENUGIE ROAD, TURN LEFT INTO OLD MAIN ROAD, JOIN RICHMOND ROAD, TURN RIGHT INTO TRAFFORD ROAD JOIN GOODWOOD ROAD, TURN LEFT INTO MAHOGANY ROAD A TO A DESIGNATED TAXI STOP AND RETURN ALONG THE SAME ROUTE TO CLERMONT TAXI RANK. (II)CLERMONT TO WESTMEAD/METROFILE AND RETURN FROM CLERMONT TAXI RANK TURN RIGHT INTO ROUTE TO CLERMONT TAXI RANK. (II)CLERMONT TO WESTMEAD/ METROFILE AND RETURN FROM CLERMONT TAXI RANK TURN RIGHT INTO CLERMONT ROAD JOIN POSSELT ROAD JOIN SHEPSTONE ROAD TURN RIGHT INTO CROMPTON STREET TURN RIGHT INTO LAUGHT STREET TURN LEFT INTO GLENUGIE ROAD TURN RIGHT INTO OLD MAIN ROAD JOIN RICHMOND ROAD TURN RIGHT INTO TRAFFORD ROAD JOIN HILLCLIMB ROAD TO MONZA ROAD TO A DESIGNATED TAXI STOP AND RETURN TO CLERMONT TAXI RANK ALONG THE SAME ROUTE. (III) CLERMONT TO WESTMEAD/BAKERY AND RETURN FROM CLERMONT TAXI RANK TURN RIGHT INTO CLERMONT ROAD JOIN POSSELT ROAD JOIN SHEPSTONE ROAD TURN RIGHT INTO CROMPTON STREET TURN RIGHT INTO LUGHT STREET TURN LEFT INTO GLENUGIE ROAD TURN RIGHT INTO OLD MAIN ROAD JOIN POSSELT ROAD TURN RIGHT INTO ALEXANDER ROAD TURN LEFT TO MALCOLM ROAD TURN RIGHT INTO CIRCUIT ROAD TURN RIGHT INTO CLARK ROAD TURN RIGHT INTO ALEXANDER ROAD TO A DESIGNATED TAXI STOP AND RETURN ALONG THE SAME ROUTE TO CLERMONT TAXI RANK.

21004R2206RK00048118 - CLERMONT TO DURBAN 12.12

FROM CLERMONT TAXI RANK TURN RIGHT INTO CLERMONT ROAD, JOIN POSSELT ROAD, TURN LEFT INTO OTTO VOLEK ROAD JOIN STAPLETON ROAD, TURN RIGHT INTO M13 JOIN N3, WESTERN FREE WAY, TURN RIGHT INTO GREY STREET, TURN LEFT INTO WEST STREET, TURN LEFT INTO ALIWAL STREET, TURN LEFT INTO LEFT INTO FINE STREET, TURN RIGHT INTO RUSSELL STREET, TURN LEFT INTO LEOPOLD STREET, JOIN MARKET STREET, UNIVERSITY AVENUE TURN RIGHT INTO RANK NO.231 WARWICK AVENUE AND RETURN WITH WARWICK AVENUE, TURN LEFT INTO CANNONGATE ROAD ONTO N3 OFF RAMP AND USE SAME ROUTE TO CLERMONT TAXI RANK.

21004R2206RK00048119 - CLERMONT TO PINETOWN 12.13

FROM CLERMONT TAXI RANK TURN RIGHT INTO CLERMONT ROAD JOIN POSSELT ROAD JOIN SHEPSTONE ROAD, TURN RIGHT INTO CROMPTON STREET, TURN RIGHT INTO UNION LANE, TURN LEFT INTO GLENUGIE ROAD JOIN MOODIE STREET, TURN RIGHT INTO HILL STREET INTO HILL STREET TAXI RANK.

RETURN

FROM HILL STREET TURN LEFT INTO MOODIE STREET JOIN GLENUGIE ROAD. TURN RIGHT INTO LAUTH STREET. TURN LEFT INTO CROMPTON STREET, TURN LEFT INTO SHEPSTONE ROAD JOIN POSSELT ROAD JOIN CLERMONT ROAD TURN RIGHT INTO NORTH ROAD TO CLERMONT TAXI

12.14 21004B2206P900048120 - CLERMONT TO WESTMEAD

FROM CLERMONT TAXI RANK TURN INTO CLERMONT ROAD JOIN POSSELT ROAD JOIN SHEPSTONE ROAD, TURN RIGHT INTO CROMPTON STREET, TURN RIGHT INTO LAUGHT STREET, TURN LEFT INTO GLENUGIE ROAD, TURN LEFT INTO OLD MAIN ROAD, JOIN RICHMOND ROAD, TURN RIGHT INTO TRAFFORD ROAD JOIN GOODWOOD ROAD, TURN LEFT INTO MAHOGANY ROAD A TO A DESIGNATED TAXI STOP AND RETURN ALONG THE SAME ROUTE TO CLERMONT TAXI RANK.

FROM CLERMONT TAXI RANK TURN RIGHT INTO CLERMONT ROAD JOIN POSSELT ROAD JOIN SHEPSTONE ROAD, TURN RIGHT INTO CROMPTON STREET, TURN RIGHT INTO LAUTH STREET, TURN LEFT INTO GLENUGIE ROAD, TURN RIGHT INTO OLD MAIN ROAD JOIN RICHMOND ROAD, TURN RIGHT INTO TRAFFORD ROAD JOIN HILLCLIMB ROAD TO MONZA TO A DESIGNATED TAXI STOP AND RETURN TO CLERMONT TAXI RANK ALONG THE

FROM CLERMONT TAXI RANK TURN RIGHT INTO CLERMONT ROAD JOIN POSSELT ROAD SHEPSTONE ROAD. TURN RIGHT INTO CROMPTON STREET. TURN RIGHT INTO LAUTH STREET, TURN LEFT INTO GLENUGIE ROAD TURN RIGHT INTO OLD MAIN ROAD JOIN RICHMOND ROAD, TURN RIGHT INTO ALEXANDER ROAD, TURN LEFT TO MALCOLM ROAD, TURN RIGHT INTO CIRCUIT ROAD, TURN RIGHT INTO CLARK ROAD, TURN LEFT INTO ALEXANDER ROAD TO A DESIGNATED TAXI STOP AND RETURN ALONG THE SAME ROUTE TO CLERMONT TAXI RANK

21004R2206P900048121 - CONDITIONS 12.15

21004A2206F300046121 - CONDITIONS
GENERAL CONDITIONS APPLICABLE TO ALL ROUTES:
1).PASSENGERS MAY BE PICKED UP AND/OR SET DOWN ONLY AT DESIGNATED TAXI RANKS OR TAXI STOPS,WHICH SHALL EXCLUDE BUS STOPS.
2) ON THE INBOUND TRIP TO DURBAN, NO PASSENGERS MAY BE PICKED UPEN ROUTE FROM ENTERING THE N3, UNTIL REACHING UNIVERSITY **AVENUE TAXI RANK NO.231**

AVENUE TAX HAND NO.2011
3) ON THE TRIP TO MOLWENI WYEBANK, NO PASSENGERS MAY BE SET DOWN UNTIL REACHING M13.
4) ENTRY OR RANKING ON PRIVATE PROPERTY IS NOT PERMITTED WITHOUT THE WRITTEN PERMISSION OF THE LANDLORD, A COPY OF WHICH MUST BE SUPPLIED TO THE BOARD.

MUST BE SUPPLIED TO THE BOARD.
5) WITHOUT HAVING ENTERED INTO AN AGREEMENT WITH OTHER OPERATORS ON A COMMON ROUTE, AS CONTEMPLATED BY SECTION 88(2) OF ACT 2000, THE PICKING UP OR SETTING OF PASSENGERS ON SUCH AGREEMENT MUST BE SUPPLIED TO THE BOARD.
6) AT RANKS, WHETHER ON-STREET OR OFF-STREET, ONLY THE TAXIS THAT CAN BE ACCOMADATED IN THE DEMARCATED AREA MAY OCCUPY THE RANK, EXCESS VEHICLES MUST HOLD ELSEWHERE.
7) RANK PERMITS OR LETTERS OF AUTHORITY MUST BE PRODUCED IN RESPECT OF ALL RANKS IN MUNICIPAL AREAS, IN PARTICULAR MAJOR TOWNS AND CITIES AND IN PARTICULAR INTER-PROVINCIAL DESTINATIONS.
8) THE ALLOCATION OF ANY ROUTE OR PORTION OF ROUTE IS SUBJECT TO THE CONDITION THAT IT HAS BEEN APPROVED AND ALLOCATED IN GOOD FAITH AND THAT SUCH ROUTE WILL BE INVALID SHOULD IT TRANSPIRE THAT THE ROUTE OR PORTION THERE OF WILL, OR HAS CAUSED CONFLICT DUE TO IT HAVING BEEN APPROVED BASED ON INCORRECT OR FALSE INFORMATION SUPPLIED TO THE BOARD OR AS RESULT OF AN ERROR, IN SUCH INSTANCE THE OPERATING LICENCE MUST BE RETURNED TO THE BOARD FOR CORRECTION.
9) THE VEHICLE MUST BE COVERED BY MOTOR VEHICLE INSURANCE AS WELL AS PERSONAL LIABILITY INSURANCE.

2206PC2206RK00050236 - KWADABEKA A TO PINETOWN 12.16

ROM KWADABEKA A TAXI RANK, PASSING KK HOSTEL TURN LEFT INTO NORTH ROAD, TURN LEFT INTO 3RD AVENUE JOINING DINKELMAN ROAD, TURN RIGHT INTO SHEPSTONE ROAD, TURN RIGHT INTO CROMPTON STREET, TURN RIGHT INTO UNION LANE, TURN LEFT INTO GLENUGIE ROAD JOINING MOODIE STREET, TURN LEFT INTO HILL STREET, INTO HILL STREET TAXI RANK AND RETURN WITH HILL STREET, TURN LEFT INTO MOODIE STREET JOIN GLENUGIE ROAD TURN RIGHT INTO LAUTH STREET, TURN LEFT INTO CROMPTON STREET, TURN LEFT INTO SHEPSTONE ROAD TURN RIGHT INTO DINKELMAN ROAD TURN LEFT INTO NORTH ROAD, AND PROCEED TO KWA-DABEKA A TAXI RANK.



LGKZNG33-2022-NOV

REGION: ALL

| 12.17 | 2206PC2206RK00050238 - KWADABEKA D TO PINETOWN

FROM KWA DABEKA, D TAXI RANK, PASSING KWA- DABEKA CLINIC TURN RIGHT INTO NORTH ROAD, TURN RIGHT INTO 3RD AVENUE JOIN DINKELMAN ROAD, TURN RIGHT INTO SHEPSTONE ROAD, TURN RIGHT INTO CROMPTON STREET, TURN RIGHT INTO UNION LANE, TURN LEFT INTO GLENUGIE ROAD JOIN MOODIE STREET, TURN RIGHT INTO HILL STREET, ITO HILL TAXI RANK AND RETURN WITH HILL STREET, TURN LEFT INTO MOODIE STREET, TURN LEFT INTO HILL STREET, TURN LEFT INTO STREET, TURN LEFT INTO STREET, TURN LEFT INTO STREET JOIN GLENUGIE ROAD, TURN LEFT INTO LAUTH STREET, TURN LEFT INTO STREET, T

12.18 | 2206PC2206LS00050241 - KWADABEKA D TO DURBAN

FROM KWADABEKA D TAXI RANK, PASSING KWADABEKA CLINIC TURN RIGHT INTO NORTH ROAD, TURN RIGHT INTO 3RD AVENUE, JOIN DINKLEMAN ROAD, JOIN OTTO VOLEK ROAD, JOIN STAPLETON ROAD, TURN LEFT TO M13, JOIN N3, WESTERN FREE WAY, TURN RIGHT INTO GREY STREET, TURN LEFT INTO WEST STREET, TURN LEFT INTO ALIWAL STREET, TURN LEFT INTO PINE STREET, TURN RIGHT INTO RUSSEL STREET, TURN LEFT INTO LEOPOLD STREET, TURN RIGHT INTO CITY MARKET, UNIVERSITY AVENUE, TURN RIGHT INTO RANK NO. 231 WARWICK AVENUE AND RETURN WITH WARWICK AVENUE, TURN LEFT INTO CANNONGATE ROAD ALONG N3 OFF RAMP AND USING THE SAME ROUTE IN THE OPPOSITE DIRECTION AND PROCEED TO KWADABEKA D TAXI RANK.

12.19 | 2206PC2206LS00050243 - KK HOSTEL TO DURBAN

FROM KK TAXI RANK TURN LEFT INTO NORTH ROAD, TURN RIGHT INTO 12TH STREET JOIN DINKELMAN ROAD JOIN OTTO VOLEK ROAD, JOIN STAPLETON ROAD, TURN RIGHT INTO M13 JOIN N3, TURN RIGHT INTO WESTERN FREEWAY, TURN RIGHT INTO GREY STREET, TURN LEFT INTO WEST STREET, TURN LEFT INTO AILWAL STREET, TURN LEFT INTO PINE STREET, TURN RIGHT INTO RUSSEL STREET, TURN LEFT INTO LEFT INTO LEFT INTO CANNONGATE ROAD ALONG N3 OFF RAMP AND USING THE SAME ROUTE PROCEEDING TO KK HOSTEL TAXI RANK.

12.20 | 2206PC2206RK00050246 - KK HOSTEL TO PINETOWN

FROM KK RANK TURN LEFT INTO NORTH ROAD, TURN RIGHT INTO 12TH STREET, JOIN DINKELMAN ROAD, TURN RIGHT INTO SHEPSTONE ROAD, TURN RIGHT INTO CROMPTON STREET, TURN RIGHT INTO HILL STREET INTO GLENUGIE ROAD, JOIN MOODIE STREET, TURN LEFT INTO HILL STREET INTO HILL STREET TAXI RANK AND RETURN WITH HILL STREET, TURN LEFT INTO MOODIE STREET, JOIN GLENUGIE ROAD, TURN RIGHT INTO LAUTH STREET, TURN LEFT INTO CROMPTON STREET, TURN LEFT INTO SHEPSTONE ROAD, TURN RIGHT INTO DINKELMAN ROAD, TURN RIGHT INTO 1ST AVENUE, TURN LEFT INTO NORTH ROAD, TURN RIGHT INTO AND INTO KK TAXI RANK.

12.21 | 2206PC2206RK00050247 - KK HOSTEL TO WESTMEAD

FROM KK TAXI RANK TURN LEFT INTO NORTH ROAD, TURN RIGHT INTO 12TH STREET, JOIN DINKELMAN ROAD, TURN RIGHT INTO SHEPSTONE ROAD, TURN LEFT INTO CROMPTON STREET, TURN RIGHT INTO LAUTH STREET, TURN LEFT INTO GLENUGIE ROAD, TURN RIGHT INTO OLD MAIN ROAD, RICHMOND ROAD, TURN RIGHT INTO TRAFFORD STREET, JOIN GOODWOOD ROAD, TURN LEFT INTO MAHOGANY ROAD TO A DESIGNATED TAXI STOP AND RETURN ALONG THE SAME ROUTE TO KK TAXI RANK.

FROM KK TAXI RANK TURN LEFT INTO NORTH ROAD, TURN RIGHT INTO 12TH STREET JOIN DINKELMAN
ROAD, TURN RIGHT INTO SHEPSTONE ROAD, TURN RIGHT INTO CROMPTON STREET, TURN RIGHT INTO LAUGHT STREET, TURN LEFT INTO
GLENUGIE ROAD, TURN RIGHT INTO OLD MAIN ROAD, RICHMOND ROAD, TURN RIGHT INTO TRAFFORD STREET JOIN HILLCLIMB ROAD, TO MONZA
ROAD TO A DESIGNATED TAXI STOP, AND RETURN ALONG THE SAME ROUTE TO KK TAXI RANK.

FROM KK TAXI RANK TURN LEFT INTO NORTH ROAD, TURN RIGHT INTO 3RD AVENUE JOIN DINKELMAN ROAD, TURN RIGHT INTO SHEPSTONE ROAD, TURN RIGHT INTO CROMPTON STREET, TURN RIGHT INTO LAUGHT ROAD, TURN LEFT INTO GLENUGIE ROAD, TURN RIGHT INTO OLD MAIN ROAD, RICHMOND ROAD, TURN RIGHT INTO ALEXANDER ROAD, TURN LEFT INTO MALCOM ROAD, TURN RIGHT INTO CIRCUIT ROAD, TURN RIGHT INTO CLARK ROAD, TURN LEFT UNTO ALEXANDER ROAD TO A DESIGNATED TAXI STOP, AND RETURN ALONG THE SAME ROUTE TO KK TAXI RANK.

12.22 | 2206LS2206RK00050252 - DURBAN TO PINETOWN

FROM RANK NO. 231 TAKING CANNONGATE ROAD OFF-RAMP, JOIN N3, TO JOIN M13 TO JOIN UNDERWOOD ROAD TURN INTO CAVERSHAME TURN LEFT INTO RAILWAY STREET TURN LEFT INTO HILL STREET AND INTO HILL STREET TAXI RANK AND RETURN ALONG THE SAME ROUTE IN REVERSE



LGKZNG33-2022-NOV

9) Applicant: NY MADONIDA 19 NO. 6769 (20294083 Association: IXOPO & DISTRICT TAXI ASSOCIATION 2376 5) Existing Licence Holder: NOT APPLICABLE 19 NO. 6769 (20294083) 19 NO. 6769 (20294083) 19 Vehicle Type: MINIBUS 10 NO. 707 APPLICABLE 19 Vehicle Type: MINIBUS 10 1 X 13 (SEATED) + 0 (STANDING) 11 Region: HARFY GWALA 12 2009002900000000000000000000000000000	1)	Application Number: APP0146917	2)	Gazette Number: LGKZNG33-2022-NOV
ID NO. 6706 120294083 ASSOCIATION TO BOX 858 ASSOCIATION IXCPO? A DISTRICT TAXI ASSOCIATION TO BOX 858 ASSOCIATION IXCPO? A DISTRICT TAXI ASSOCIATION TO TAPPILICABLE 10 Existing Licence Holder: NOT APPLICABLE 10 TO TAPPILICABLE 11 TO SEGMENT MARKED ON TO THE TERMANITZBURIO HEROM KNOP OF BANK, TURN RIGHT HITO P312 FOAD, TURN TO LEFT P52 HOAD (R 59) CHOSSING LIMKOMAAS HIVEH BRIDGE; PASS OUTSIDE RIGHMOND, THORNWILLE RITO ALEXANDER ROAD, PIETEMANITZBURG TURN LEFT DURBAN ROAD - CHIEF ALBERT LUTHLILL (COMMERCIAL) TO TAXI RANK AND RETURN TO KNOP DURBAN ROAD. PIETEMANITZBURG TURN LEFT DURBAN ROAD - CHIEF ALBERT LUTHLILL (COMMERCIAL) TO TAXI RANK AND RETURN TO KNOP DURBAN ROAD. PIETEMANITZBURG TURN LEFT DURBAN ROAD - CHIEF ALBERT LUTHLILL (COMMERCIAL) TO TAXI RANK AND RETURN TO KNOP DURBAN ROAD - CHIEF ALBERT LUTHLILL (COMMERCIAL) TO TAXI RANK AND RETURN TO KNOP DURBAN ROAD - CHIEF ALBERT LUTHLILL (COMMERCIAL) TO TAXI RANK AND RETURN TO KNOP DURBAN ROAD - CHIEF ALBERT LUTHLILL (COMMERCIAL) TO TAXI RANK AND RETURN TO KNOP DURBAN ROAD - CHIEF ALBERT LUTHLILL (COMMERCIAL) TO TAXI RANK AND RETURN TO KNOP DURBAN ROAD - CHIEF ALBERT LUTHLILL (COMMERCIAL) TO TAXI RANK AND RETURN TO KNOP DURBAN ROAD - CHIEF ALBERT LUTHLILL (COMMERCIAL) TO TAXI RANK AND RETURN TO KNOP DURBAN ROAD - CHIEF ALBERT LUTHLILL (COMMERCIAL) TO TAXI RANK AND RETURN TO KNOP DURBAN ROAD - CHIEF ALBERT LUTHLILL (COMMERCIAL) TO TAXI RANK AND RETURN TO TAXI RANK AND RETURN TO TAXI RANK AND ROAD TO TAXI RANK AND RETURN TO TAXI RANK PROAD TO RETURN TO TAXI RANK AND ROAD	1	Applicant: NV MADONDA	•	Applicant Address:
5) Existing Licence Holder: NOT APPLICABLE (b) Operating Licence Holder Address: (c) NOT APPLICABLE (c) Operating Licence Number: NOTAYAILABLE (d) TAPPLICABLE (e) Operating Licence Number: NOTAYAILABLE (e) Vehicle Type: MINIBUS (e) 1 X 13 (SEATED) + 0 (STANDING) (f) Region: HARPY GWALA (ii) 1 X 13 (SEATED) + 0 (STANDING) (iii) 1 X 13 (SEATED) + 0 (STANDING) (iiii) 1 X 13 (SEATED) + 0 (STANDING) (ii	'		,	
5) Estating Licence Holder: NOT APPLICABLE (9) Existing Licence Holder Address: NOT APPLICABLE (10 N. NOT APPLICABLE) 7) Type of application: NEW OPERATING LICENCE (8) Operating Licence Number: NOTAVAILABLE (11) Experimental Properties (11) Region: HARRY QWALA (11) Regi		ASSOCIATION: INC. O & DIOTHIOT TAXAACCOMMICTOR		
Type of application: NEW OPERATING LICENCE 8) Operating Licence Number: NOTAVAILABLE 7) Type of application: NEW OPERATING LICENCE 8) Operating Licence Number: NOTAVAILABLE 7) Type of application: NEW OPERATING LICENCE 8) Operating Licence Number: NOTAVAILABLE 7) Region: HARPY GWALA 12.1 22099U22058T1009100: INOPO TO PIETERMARITZBURG 12.2 2099U22058T10091000: INOPO TO PIETERMARITZBURG 12.3 PROMINGOP TAMA, TURN INGERT INTO 912 ROAD, PIETERMARITZBURG UNIN LEFT DURBAN ROADCHER ALBERT LUTHAU (COMMERCIAL) STI 12.1 TURN INGER INTO LALEXANDER ROAD, PIETERMARITZBURG UNIN LEFT DURBAN ROADCHER ALBERT LUTHAU (COMMERCIAL) STI 12.3 TURN ROAD AND THE INDEP TO SEARCH STORIE 12.4 PROMINGOP TAMA TRANK. TURN RIGHT INTO P 912, TURN LEFT TO P23-1 RASSING DONNYBROOK VILLAGE TO BLAZIUS STORIE, WITH PICKING & PROPERING OF PASSENGERS AND RETURN TO DOPO TAM RANK UNINS THE SAME ROUTE. 12.3 PROMINGOP TAMA TRANK. TURN RIGHT INTO P 912, TURN LEFT TO P23-1 RASSING DONNYBROOK VILLAGE TO BLAZIUS STORIE, WITH PICKING & PROPERING OF PASSENGERS AND RETURN TO DOPO TAM RANK UNINS ROHE THE NOTO P12 ROAD, AFTER SAM TURN RIGHT INTO P2.2 ROAD TO HIGH-FLATS AND ABOUT 25KM FROM MORE THAN THE ROOT P1.2 ROAD AND RETURN TO DEPENDENCE AND RETURN TO ROOT P1.2 ROAD AND RETURN TO THE ROOTE AND THE CHERCAL TO BLAZIUS STORIE, WITH PICKING & PASSENGERS ALONG THE ROUTE. RETURN TO ROOT P1.2 ROAD AND RETURN TO ROOT P1.2 ROAD AND RETURN TO ROOT P1.2 ROAD AND RETURN TO P1.2 ROAD AND ALTERNATIVE ROAD TO P1.2 ROAD AND RETURN TO P1.2 ROAD AND ALTERNATIVE ROAD TO P1.2 ROAD AND ALTERNATIVE ROAD TO P1.2 ROAD AND RETURN TO P1.2 ROAD AND ALTERNATIVE ROAD TO ROOT P1.2 ROAD AND ROOT P1.2 ROAD AND ALTERNATIVE ROAD TO ROOT P1.2 ROAD AND ROOT P1.2 ROAD AND ALTERNATIVE ROAD TO ROOT P1.2 ROAD AND ROOT P1.2 ROAD AND ALTERNATIVE ROAD TO ROOT P1.2 ROAD AND ROOT P1.2 ROAD AND ALTERNATIVE ROAD TO ROOT P1.2 ROAD AND ROOT P1.2 ROAD AND ALTERNATIVE ROAD TO ROOT P1.2 ROAD AND ROOT P1.2 ROAD AND ALTERNATIVE ROAD TO ROOT P1.2 ROAD AND ROOT P1.2 ROAD AND ALTERNATIVE ROAD TO R		Eviation License Halder, NOT APPLICABLE		
9) Vehicle Type: MINIBUS 10) 1 X 13 (SEATED) + 0 (STANDING) 11 Region: HARRY GWALA 12.1 2208042208010051091 (XXPO TO PIETERMARITZBURG FROM IXOPO RANK, TURN RIGHT INTO P312 ROAD, TURN TO LEFT P5-2 ROAD (B 50) CROSSING UMKOMARS RIVER BRIDGE, PASS OUTSIDE RICHARD, THORNULE, BOTO, TAKENARDE AND ADDRIVERS AND ADDR	5)		6)	
9) Vehicle Type: MINIBUS 10) 1 X 13 (SEATED) + 0 (STANDING) 11 Region: HARRY GWALA 12.1 2208042208010051091 (XXPO TO PIETERMARITZBURG FROM IXOPO RANK, TURN RIGHT INTO P312 ROAD, TURN TO LEFT P5-2 ROAD (B 50) CROSSING UMKOMARS RIVER BRIDGE, PASS OUTSIDE RICHARD, THORNULE, BOTO, TAKENARDE AND ADDRIVERS AND ADDR				
9) Vehicle Type: MINIBUS 10) 1 X 13 (SEATED) + 0 (STANDING) 11 Region: HARRY GWALA 12.1 2208042208010051091 (XXPO TO PIETERMARITZBURG FROM IXOPO RANK, TURN RIGHT INTO P312 ROAD, TURN TO LEFT P5-2 ROAD (B 50) CROSSING UMKOMARS RIVER BRIDGE, PASS OUTSIDE RICHARD, THORNULE, BOTO, TAKENARDE AND ADDRIVERS AND ADDR	7)	Type of application: NEW OPERATING LICENCE	8)	Operating Licence Number: NOTAVAILABLE
12.1 22698U22089T0051990- IXOPO TO PIETEMARITZBURG FROM MOOP DANK TURN RIGHT INTO P312 ROAD. TURN TO LEFT P3-2 ROAD (R 56) GROSSING UMKOMAAS RIVER BRIDGE; PASS OUTSIDE RICHMOND, TH-ORNVILLE INTO ALEXANDER ROAD, PIETEMARITZBURG TURN LEFT DUBBAN ROAD. CHIEF ALBERT LUTH-LUI COMMERCIAL; BTI TURN RIGHT INTO LUNGABLOGE LUXANDER ROAD, PIETEMARITZBURG TURN LEFT DUBBAN ROAD. CHIEF ALBERT LUTH-LUI COMMERCIAL; BTI TURN RICHMOND, TH-ORNVILLE INTO ALEXANDER ROAD, PIETEMARITZBURG TURN LEFT TURN DEPORTSOON NEMBEZ; ISTRAMONDS) OF PIETEMA MOOP TARK RAMK, TURN RICHT INTO P312 TURN LEFT TO P23-1 PASSING DORNYBROOK VILLAGE TO BLAZIUS STORE, WITH PICKING & PROOP PICE PASSENGERS AND RETURN TO SUXPO TARK RAMK USING THE SAME ROUTE. 12.3 22088UZ2089U00051091 - IXOPO TO HIGHELATS FROM MOOP TARK RAMK TURN RICHT INTO 10 XOPO TARK RAMK USING THE SAME ROUTE. 12.4 22088UZ2089U00051092 - IXOPO TO HIGHELATS FROM MOOP TARK RAMK TURN RICHT INTO 10 XOPO TARK RAMK USING THE BLACK THAT AND ARE PICKING AND ABOUT 25KM FROM XOP TURN LEFT INTO THE HIGHELATS TAXI RAMK PICKINGUP AND DROPPING OFF OF PASSENGERS ALONG THE ROUTE. RETURN TO IXOPO USING SAME ROUTE 25 THE CHIEF THAT THE RICHT TO THE HIGHELATS TAXI RAMK PICKINGUP AND DROPPING OFF OF PASSENGERS ALONG THE ROUTE. RETURN TO IXOPO USING FROM MOOP TAXI RAMK RIGHT INTO 931 ROUTE AND THE AREA TO THE ROUTE. RETURN TO IXOPO USING FROM MOOP TAXI RAMK RIGHT INTO 931 ROUTE AND THE AREA TO THE A	1		•	
FROM MOCHO ANK, TURN RIGHT INTO P312 ROAD, TURN TO LETT P5, 2 ROAD IT 60 FROSSING UMCOMAS RIVER BRIDGE, PASS OUTSIDE RICHMOND, THORNMULE INTO ALEXANDER ROAD, PIETRA BRIDGE, PASS OUTSIDE RICHMOND, THORNMULE INTO ALEXANDRA CHAPTER LIGHT INTO DANGEN BRIDGE PASS OUTSIDE RICHMOND, THORNMULE INTO ALEXANDRA CHAPTER LIGHT INTO DANGEN BRIDGE PASS OUTSIDE RICHMOND, THORNWULE INTO ALEXANDRA CHAPTER SHEET, INTO PROFESSOR NYEMBEZ (SYMMONDS) CE TAXIR RAKK AND RETURN TO KORPO TO BE SAME ROUTE. 12.2 2008UZ2008U00051091 - INCPO TO BLAZIUS STORE FROM MOCH TAXI RAKK TURN RICHT INTO P312. TURN LEFT TO P23-1 PASSING DONNYBROOK VILLAGE TO BLAZIUS STORE, WITH PICKING & DROPPING OF PASSENGERS AND RETURN TO XIZO TAXIR RAKK USING THE SAME ROUTE. 12.3 2008UZ2008U00051091 - INCPO TO BLAZIUS STORE FROM MOCHO TAXI RAKK TURN RICHT INTO P312. ROAD, AFTES 8KM TURN RIGHT INTO P 22-2 ROAD TO HIGHELATS AND ABOUT 28KM FROM MOCHOT THIS LIGHT INTO THE RIGHT INTO TO P312 ROAD. AFTES 8KM TURN RIGHT INTO P 22-2 ROAD TO HIGHELATS AND ABOUT 28KM FROM MOCHOT THIS LIGHT INTO THE RIGHT INTO P312 ROAD. AFTES 8KM TURN RIGHT INTO P22-2 ROAD TO HIGHELATS AND ABOUT 28KM FROM MOCHOT THIS LIGHT INTO THE RIGHT INTO P312 ROAD ROUTE. 12.4 22008UZ2009U00051091 - INCPO TO EMASAMIN 12.4 22008UZ2009U00051091 - INCPO TO EMASAMIN 12.4 22009UZ2009U00051091 - INCPO TO EMASAMIN 12.5 22009UZ2009U00051091 - INCPO TO EMASAMIN 12.6 22009UZ2009U00051091 - INCPO TO EMASAMIN 12.6 22009UZ2009U00051091 - INCPO TO EMASAMIN 12.6 22009UZ2009U00051091 - INCPO TO EMASAMIN 12.7 2009UZ2009U00051091 - INCPO TO EMASAMIN 12.8 22009UZ2009U00051091 - INCPO TO EMASAMIN 12.8 22009UZ2009U00051091 - INCPO TO EMASAMIN 12.9 22009UZ2009U00051091 - INCPO TO EMASAMIN 12.9 22009UZ2009U00051091 - INCPO TO EMASAMIN 12.9 22009UZ2009U00051091 - INCPO TO INDEX PICKED ROAD AFTER THE TITO P23-1 ROAD AND ALTERNATIVE ROAD TO THANK HURSH RIGHT INTO P312 ROAD AFTER THE TITO P23-1 ROAD AND ALTERNATIVE ROAD TO THANK HURSH RIGHT INTO P312 ROAD AFTER THE TITO P312 ROAD AND ATTERNATIVE ROAD TO THANK HURSH	1	· · · · · · · · · · · · · · · · · · ·	,	- (-)
RICHMOND, THORWILLE INTO ALEXANDER ROAD, PIETERMARITZURG TURN LEFT DURBAN ROAD, -OHER ALBERT LUTHUL (COMMERCIA). TO TORRO TO THE RANGE ROUTE. 12.2 ZORGUIZZORGUIZORGUIA RELIGION TO KOPPO USING THE SAME ROUTE. FROM MOPO TAXI RANK, TURN RIGHT INTO P 312, TURN LEFT TO P23-1 PASSING DONNYBROOK VILLAGE TO BLAZIUS STORE. WITH PICKING & DROPPING OF PASSENGERS AND RETURN TO KOPPO TAXI RANK, TURN RIGHT TINTO P 312, TURN LEFT TO P23-1 PASSING DONNYBROOK VILLAGE TO BLAZIUS STORE. WITH PICKING & DROPPING OF PASSENGERS AND RETURN TO KOPPO TAXI RANK. TURN RIGHT TINTO P 312 ROAD, AFTER ZMIT TURN RIGHT INTO P 32-2 PASSING DONNYBROOK VILLAGE TO BLAZIUS STORE, WITH PICKING & DROPPING OF PASSENGERS AND RETURN TO KOPPO TAXI RANK. TURN RIGHT TIND P 313 ROAD, AFTER ZMIT TURN RIGHT INTO P 22-2 ROAD TO HIGHFLATS AND ABOUT 25KM FROM MOP TURN LEFT INTO THE HIGHFLATS TAXI RANK. PICKING-UP AND DROPPING OFF PASSENGERS ALONG THE ROUTE. RETURN TO KXPO USING SAME ROUTE AS THE FORWARD ROUTE. 12.4 22069U22089U00051994 - KXPO TO EMASAMINI FROM MOP TO STATE THE AND ADD THE RETURN TO KXPO USING SAME ROUTE AS THE FORWARD ROUTE. 12.5 PASSENGERS ALONG THE ROUTE RETURN TO KXPO USING THE BOAD ADD THE RETURN RIGHT INTO P 14 ROAD OR ALTERNATIVE ROAD PSO? INTO PSS IT TO HELLA ROAD OR DISE SODO STORE OR DS22 GOVINTABA KRALL EMASAMINI. PICKING AND DROPPING PASSENGERS ALONG THE ROUTE. RETURN TO KXPO USING THE SAME ROUTE. 12.5 PASSENGERS AND THE TOP TO KXPO USING THE SAME ROUTE. 12.6 PASSENGERS ALONG THE ROUTE RETURN TO KXPO USING THE SAME ROUTE. 12.6 PASSENGERS ALONG THE ROUTE RETURN ROUTE TO KXPO USING THE SAME ROUTE. 12.7 PASSENGERS ALONG THE ROUTE RETURN TO KXPO USING THE SAME ROUTE. 12.8 PASSENGERS ALONG THE ROUTE RETURN TO KXPO USING THE SAME ROUTE. 12.7 PASSENGERS ALONG THE ROUTE RETURN TO KXPO USING THE SAME ROUTE. 12.7 PASSENGERS ALONG THE ROUTE RETURN TO KXPO USING THE SAME ROUTE. 12.8 PASSENGERS ALONG THE ROUTE RETURN TO KXPO USING THE SAME ROUTE. 12.9 PASSENGERS ALONG THE ROUTE RETURN TO KXPO USING THE SAME ROUTE. 12.1 PASSENGERS ALON	12.1	22069U22068T10051090 - IXOPO TO PIETERMARITZBURG		
TURN RIGHT INTO LANGALIBALEE (LONGMARKET) STREET, TURN LEFT INTO 80SHOFF STREET, INTO PROFESSOR NYEMBEŽI (SYMMONDS) CE TAXI RAMK AND RETURN TO KOPO TO BULZUUS STORE FROM KOPO TAXI RAMK, TURN RIGHT INTO 912, TURN LEFT TO P23-1 PASSING DONNYBROOK VILLAGE TO BLAZIUS STORE, WITH PICKING & BOOPPING OF PASSENGERS AND RETURN TO KOPO TAXI RAMK USING THE SAME ROUTE. 2069U22089U20051092 : KOPO TO HIGHFLATS FROM KOPO TAXI RAMK TURN RIGHT INTO P312 ROAD, AFTER 2KM TURN RIGHT INTO P 22-2 ROAD TO HIGHFLATS AND ABOUT 25KM FROM KOP TURN LEFT TO THE HIGHFLAN BOOK TO THE STREAM. PICKING-LIP AND DROPPING OFF PASSENGERS ALONG THE ROUTE. RETURN TO KOPO USING TURN LEFT TO THE HIGHFLAN BOOK TO THE STREAM. PICKING-LIP AND DROPPING OFF PASSENGERS ALONG THE ROUTE. RETURN TO KOPO USING TURN LEFT TO THE HIGHFLAN BOOK TO THE STREAM. PICKING-LIP AND DROPPING OFF PASSENGERS ALONG THE ROUTE. RETURN TO KOPO USING TURN LEFT TO TO P3-1 TO HELD AND THE STREAM TURN RIGHT INTO P22-1 ROAD ABOUT 25KM TURN RIGHT INTO P14-1 ROAD OR ALTERNATIVE ROAD P50' INTO P53' TO HELLA ROAD OR 10 168 SODO STORE OR 1022'S GOVINTABA KRALL EMASAMINI. PICKING AND DROPPING PASSENGERS ALONG THE ROUTE. RETURN TO KOPO USING THE SAME ROUTE 12.5 ZOSBUZZOBBUDOSIOSO-I KOPO TO HANGAMANI FROM KOPO TAXI RANK TURN RIGHT INTO P312 ROAD AFTER 1 KM TURN LEFT INTO P23-1 ROAD AND ALTERNATIVE ROAD TO HANGAMANI, P507. P114, D505. PICKING AND DROPPING OF PASSENGERS ALONG THE ROUTE. RETURN ROUTE TO MOPO USING THE SAME ROUT 12.6 ZOSBUZZOBBUDOSIOSO-I KOPO TO USING THE SAME ROUTE 12.7 ZOSBUZZOBBUDOSIOSO-I KOPO TO MADZIKANE FROM KOPO TAXI RANK TURN RIGHT INTO P312 ROAD AFTER 1 KM TURN LEFT INTO D23-1 ROAD AND ALTERNATIVE ROAD INTO LUFAFA ASSIN AND ASSIS INTO LUFAFA PICKING RAND DROPPING OF PASSENGERS ALONG THE ROUTE. RETURN TO IXOPO USING THE SAME ROUTE 12.7 ZOSBUZZOBBUDOSIOSO-I KOPO TO MADZIKANE FROM KOPO TAXI RANK TURN RIGHT INTO P312 ROAD AFTER 1 KM TURN LEFT INTO D231 ROAD ADD AND ALTERNATIVE ROAD INTO LUFAFA ASSIN AND ASSIS INTO LUFAFA PICKING RAND DROPPING PASSENGERS ALONG THE ROUTE.		FROM IXOPO RANK, TURN RIGHT INTO P312 ROAD, TURN TO LEFT P5-2 ROA	AD (R 56)	CROSSING UMKOMAAS RIVER BRIDGE; PASS OUTSIDE
FROM IXOPO TAXI RANK, TURN RIGHT INTO P 312, TURN LEFT TO P23-1 PASSING DONNYBROOK VILLAGE TO BLAZIUS STORE, WITH PICKING & DROPPING OF PASSENGERS AND RETURN TO MOPO TAXI RANK USING THE SAME ROUTE. FROM IXOPO TAXI RANK TURN RIGHT INTO P312 ROAD, AFTER 2KM TURN RIGHT INTO P 22-2 ROAD TO HIGHELATS AND ABOUT 25KM FROM IXOT TURN LEFT INTO THE INTERIOR LINE THAT TO REPORT AND RETURN TO RIXOR SAME ROUTE. 12-4 20080220800005199-1 KOPO TO MASAMINI FROM IXOPO TAXI RANK RIGHT INTO P312 ROAD IXIN TURN LEFT INTO P22-1 ROAD ABOUT 25KM TURN RIGHT INTO P14 ROAD OR ALTERNATIVE ROAD P59 INTO P351 TO P351 TO P351 TO F16 LEA ROAD OR D169 SODO STORE OR D222 GOYINTABA KRAIL EMASAMINI PICKING AND DROPPING PASSENGERS ALONG THE ROUTE. RETURN TO IXOPO USING THE SAME ROUTE 12-5 20080220800005190-5 KOPO TO HANGAMANI FROM IXOPO TAXI RANK TURN RIGHT INTO P312 ROAD AFTER 1 KM TURN LEFT INTO P23-1 ROAD ABOUT 25KM TURN RIGHT INTO P14 ROAD OR ALTERNATIVE ROAD P59 INTO P351 TO F351		RICHMOND, THORNVILLE INTO ALEXANDER ROAD, PIETERMARITZBURG TU TURN RIGHT INTO LANGALIBALELE (LONGMARKET) STREET, TURN LEFT INT	RN LEFT	DURBAN ROAD - CHIEF ALBERT LUTHULI (COMMERCIAL) STREET,
DROPPING OF PASSENGERS AND RETURN TO INOPO TAXI RANK USING THE SAME ROUTE. 2.2 2009U22009000051092 - IXOPO TO HIGHELATS FROM IXOPO TAXI BANK TURN RIGHT INTO P312 ROAD, AFTER 2KM TURN RIGHT INTO P 22-2 ROAD TO HIGHELATS AND ABOUT 25KM FROM IXOP SAME ROUTE. RETURN TO IXOPO USING THE ROUTE. RETURN TO IXOPO USING THE ROUTE RETURN TO IXOPO USING THE ROUTE RETURN TO IXOPO USING THE ROUTE. RETURN TO IXOPO USING THE ROUTE RETURN TO IXOPO USING THE SAME ROUTE. 2.009U22009U00051094 - IXOPO TO EMASAMINI FROM IXOPO TAXI RANK RIGHT INTO P312 ROAD 1KM TURN LEFT INTO P23-1 ROAD ABOUT 25KM TURN RIGHT INTO P114 ROAD OR ALTERNATIVE ROAD P507 INTO P531 TO HELLA ROAD OR DIGHS 500D STORE OR D232 GOVINTABA KRALL EMASAMINI. PICKING AND DROPPING PASSENGERS ALONG THE ROUTE. RETURN TO IXOPO USING THE SAME ROUTE. 2.009U22009U000051095 - IXOPO TO HLANGANANI FROM IXOPO TAXI RANK TURN RIGHT INTO P312 ROAD AFTER 1 KM TURN LEFT INTO P23-1 ROAD AND ALTERNATIVE ROAD TO HLANGANANIPSOT/P114 D293. PICKING AND DROPPING OF PASSENGERS ALONG THE ROUTE. RETURN ROUTE TO IXOPO USING THE SAME ROUTE. 2.009U22009U00051096 - IXOPO TO LUFAFA FROM IXOPO TAXI RANK TURN RIGHT INTO P32-1 ROAD AFTER 1 KM TURN RIGHT INTO P44 ROAD AND ALTERNATIVE ROAD INTO LUFAFA A3394 A3394 AND A3390 INTO LUFAFA PICKING AND DROPPING OF PASSENGERS ALONG THE ROUTE. RETURN TO IXOPO IS THE SAME ROUTE. 2.2099U220090000051096 - IXOPO TO LUFAFA FROM IXOPO TAXI RANK TURN RIGHT INTO P32-1 ROAD AFTER 1 KM TURN RIGHT INTO P34 ROAD AND AKIN THE P34 ROAD TURN LEFT INTO P35 ROAD A B50UT SOKKI ON THE P34 ROAD TURN LEFT INTO P35 ROAD A B50UT SOKKI ON THE P34 ROAD TURN LEFT INTO P35 ROAD A B50UT SOKKI ON THE P34 ROAD TURN LEFT INTO P35 ROAD AFTER 1 KM TURN RIGHT INTO P35 ROAD AFTER 1 KM TURN RIGHT INTO P37 ROAD AFTER ABOUT SOKKI ON THE ROUTE RETURN TO IXOPO USING THE SAME ROUTE. 2.009U22009U200001099 - IXOPO TO MAHENLE FROM IXOPO TAXI RANK TURN RIGHT INTO P312 ROAD AFTER 1 KM TURN RIGHT INTO P327 ROAD AND AFTER ABOUT SOKM TURN LEFT INTO P327 ROAD AND DATE P35 ROAD TO MAHENLE F1 ROAD P35	12.2	22069U22069U00051091 - IXOPO TO BLAZIUS STORE		
FROM IXOPO TAXI RANK TURN RIGHT INTO PSI2 ROAD, AFTER 2KM TURN RIGHT INTO P 22-2 ROAD TO HIGHELATS AND ABOUT 28KM FROM IXOP TURN LEFT INTO THE HIGHELATS TAXI RANK. PICKING-UP AND DROPPING OFF OF PASSENGERS ALONG THE ROUTE. RETURN TO IXOPO USING SAME PROVIDES. AS THE ROUTE AS THE ROWN AND ROUTE AS THE FORWARD ROUTE. 2.02691222696912000051096 - IXOPO TO EMASAMINI FROM IXOPO TAXI RANK RIGHT INTO P218 ROAD 1KM TURN LEFT INTO P23-1 ROAD ABOUT 25KM TURN RIGHT INTO P114 ROAD OR ALTERNATIVE ROAD P507 INTO P531 TO HELLA ROAD OR D 168 SODD STORE OR D222 GOYINTABA KRALL EMASAMINI. PICKING AND DROPPING PASSENGERS ALONG THE ROUTE. RETURN TO XIPO 100 USING THE SAME ROUTE. 12.5 2206912226981200051096 - IXOPO TO HLANGANANI FROM IXOPO TAXI RANK TURN RIGHT INTO P312 ROAD AFTER 1 KM TURN LEFT INTO P23-1 ROAD AND ALTERNATIVE ROAD TO HLANGANANI P507 P514 D259. PICKING AND DROPPING OF PASSENGERS ALONG THE ROUTE RETURN ROUTE TO IXOPO USING THE SAME ROUTE. 12.6 2206912220691200051096 - IXOPO TO LUFAFA FROM IXOPO TAXI RANK TURN RIGHT INTO P32-3 ROAD AFTER 1 KM TURN RIGHT INTO D48 ROAD AND ALTERNATIVE ROAD INTO LUFAFA A3394 A3394 A3394 A3394 A3394 A339 INTO LUFAFA PICKING AND DROPPING OF PASSENGERS ALONG THE ROUTE. RETURN TO IXOPO IS THE SAME ROUTE. 12.7 2206912220691200051096 - IXOPO TO LUFAFA FROM IXOPO TAXI RANK TURN RIGHT INTO P32-3 ROAD AFTER 1 KM TURN RIGHT INTO P33-1 ROAD ABOUT 3XKH ON THE P53-1 ROAD TURN LEFT INTO P33-1 ROAD ABOUT 3XKH ON THE P53-1 ROAD TURN LEFT INTO P33-1 ROAD ABOUT 3XKH ON THE P53-1 ROAD TURN LEFT INTO P33-1 ROAD ABOUT 3XKH ON THE P53-1 ROAD TURN LEFT INTO P33-1 ROAD ABOUT 3XKH ON THE P53-1 ROAD TURN LEFT INTO P33-1 ROAD ABOUT 3XKH ON THE P53-1 ROAD TURN LEFT INTO P33-1 ROAD ABOUT 3XKH ON THE P53-1 ROAD TURN LEFT INTO P33-1 ROAD ABOUT 3XKH ON THE P53-1 ROAD TURN LEFT INTO P33-1 ROAD ABOUT 3XKH ON THE P53-1 ROAD TURN LEFT INTO P33-1 ROAD ABOUT 3XKH ON THE P53-1 ROAD ABOUT 3XKH ON THE R53-1 ROAD TIRN RIGHT INTO P31-2 ROAD AFTER 1 KM TURN LEFT INTO P32-1 ROAD ABOUT 3XKH ON THE P53-1 ROAD ABOUT 3XKH ON TH				
TURN LEFT INTO THE HIGHELATS TAXI RANK, PICKING-UP AND DROPPING OFF OF PASSENGERS ALONG THE ROUTE. RETURN TO IXOPO USING SAME ROUTE AS THE FORWARD ROUTE. 12.4 22059U22059U20051094 - IXOPO TO EMASAMINI ROUTE OF THE TOWN THE THE TO	12.3	22069U22069U00051092 - IXOPO TO HIGHFLATS		
12.4 22069U2006100051094 - IXOPO TO EMASAMINI FROM IXOPO TAXI RANK RIGHT INTO P312 ROAD 1KM TURN LEFT INTO P23-1 ROAD ABOUT 25KM TURN RIGHT INTO P114 ROAD OR ALTERNATIVE ROAD P507 INTO P531 TO HELLA ROAD OR D 166 SODD STORE OR D232 GOVINTABA KRALL EMASAMINI. PICKING AND DROPPING PASSENGERS ALONG THE ROUTE. RETURN TO IXOPO USING THE SAME ROUTE. 12.5 22069U22069U00051095 - IXOPO TO HLANGANANI FROM IXOPO TAXI RANK TURN RIGHT INTO P312 ROAD AFTER 1KM TURN LEFT INTO P23-1 ROAD AND ALTERNATIVE ROAD TO HLANGANANI P507 P114,0295. PICKING AND DROPPING OF PASSENGERS ALONG THE ROUTE. RETURN ROUTE TO IXOPO USING THE SAME ROUT 12.6 22069U22069U00051096 - IXOPO TO LUFAFA A3394 A3391 AND A3390 INTO LUFAFA PICKING AND DROPPING PASSENGERS ALONG THE ROUTE. RETURN ROUTE TO IXOPO USING THE SAME ROUT 12.7 22069U22069U00051097 - IXOPO TO MADZIKANE FROM IXOPO TAXI RANK TURN RIGHT INTO P312 ROAD AFTER 1KM TURN LEFT INTO D84 ROAD AND ALTERNATIVE ROAD INTO LUFAFA A3394 A3391 AND A3390 INTO LUFAFA PICKING AND DROPPING PASSENGERS ALONG THE ROUTE. RETURN TO IXOPO IS THE SAME ROUTE. 12.7 22069U22069U00051097 - IXOPO TO MADZIKANE FROM IXOPO TAXI RANK TURN RIGHT INTO P312 ROAD AFTER 1KM TURN LEFT INTO P231 ROAD ABOUT 30KM ON THE P231 ROAD TURN LEFT INTO P128 ROAD AND BKM INTO P48 ROAD TO P9.3 BOAD TURN LEFT INTO P304 ROAD INTO CREIGHTON VILLAGE (PICKING AND DROPPING OF PASSENGERS), PROCEEDING INTO OTHE ROAD TO AMACHELE 12.2 22069U22069U00051099 - IXOPO TO MADZIKANE LOCATION. PICKING AND DROPPING PASSENGERS ALONG THE ROUTE. RETURN TO IXOPO USING THE SAME ROUTE. RETURN TO IXOPO USING THE SAME ROUTE. 12.9 22069U22069U00051099 - IXOPO TO EMAZABEKWEN IXOPO USING THE SAME ROUTE. RETURN TO IXOPO USING THE SAME ROUTE. 12.9 22069U22069U00051099 - IXOPO TO EMAZABEKWEN IXOPO USING THE SAME ROUTE. RETURN TO IXOPO USING THE SAME ROUTE. 12.10 22069U22069U00051099 - IXOPO TO EMAZABEKWEN IXOPO USING THE ROUTE RETURN TO D ROAD AFTER 1KM TURN LEFT INTO D 7221 ROAD ABOUT 5KM TURN RIGHT INTO P312 ROAD AFTER INTO THE P5 ROAD TURN RIGHT INTO P312 ROAD PROCEED A				
FROM IXOPO TAXI RANK RIGHT INTO P312 ROAD IKM TURN LEFT INTO P23-1 ROAD ABOUT 25KM TURN RIGHT INTO P311 TO 1414 ROAD OR ALTERNATIVE ROAD P607 INTO P331 TO INTO P331 ROAD ARD ROAD TO HANGAMANI P907 P114 D2395, PICKING AND DROPPING OF PASSENGERS ALONG THE ROUTE. RETURN ROUTE TO IXOPO USING THE SAME ROUTE. 22669U22069U00051096 - IXOPO TO LUFAFA FROM IXOPO TAXI RANK TURN RIGHT INTO P323 ROAD AFTER 15KM TURN RIGHT INTO D49 ROAD AND ALTERNATIVE ROAD INTO LUFAFA A3394 A3391 AND A3390 INTO LUFAFA PICKING AND DROPPING OF PASSENGERS ALONG THE ROUTE. RETURN TO IXOPO IS THE SAME ROUTE. 22669U22069U00051097 - IXOPO TO MADZIKANE FROM IXOPO TAXI RANK TURN RIGHT INTO P312 ROAD AFTER 15KM TURN RIGHT INTO D44 ROAD AND ALTERNATIVE ROAD INTO LUFAFA A3394 A3391 AND A3390 INTO LUFAFA PICKING AND DROPPING OF PASSENGERS ALONG THE ROUTE. RETURN TO IXOPO IS THE SAME ROUTE. 12.7 22669U22069U00051097 - IXOPO TO MADZIKANE FROM IXOPO TAXI RANK TURN RIGHT INTO P312 ROAD AFTER 15KM TURN LEFT INTO P231 ROAD ABOUT 30KM ON THE P231 ROAD TURN LEFT INTO P232 ROAD AND BKM INTO P36 ROAD TO P38 ROAD TURN LEFT FROM P39 ROAD INTO CREIGHTON VILLAGE (PICKING AND DROPPING OF PASSENGERS), PROCEEDING INTO D14 ROAD TO MADZIKANE LOCATION. PICKING AND DROPPING PASSINGERS ALONG THE ROUTE AS FORWARD ROUTE. 12.8 22669U22069U0005109 - IXOPO TO MADZIKANE LOCATION. PICKING AND DROPPING PASSINGERS ALONG THE ROUTE AS FORWARD ROUTE. 12.9 22669U22069U0005109 - IXOPO TO EMAZELEE PICKING AND DROPPING PASSENGERS ALONG THE ROUTE. RETURN TO IXOPO USING THE SAME ROUTE. 12.9 22669U22069U0005109 - IXOPO TO EMAZELEE PICKING AND DROPPING PASSENGERS ALONG THE ROUTE. RETURN TO IXOPO USING THE SAME ROUTE. 12.10 22669U22069U0005109 - IXOPO TO DEAMCABEKWENI 12.11 IXOPO USING THE SAME ROUTE. RETURN TO IXOPO USING THE SAME ROUTE. 12.12 22669U22069U0005109 - IXOPO TO DEAMCAB			OFF OF F	PASSENGERS ALONG THE ROUTE. RETURN TO IXOPO USING THE
BOAD PSOT INTO PS31 TO HELLA ROAD OR DIGS SODO STORE OR D232 GOYINTABA KRALL EMASAMINI. PICKING AND DROPPING PASSENGERS ALONG THE ROUTE. RETURN TO INCOPO USING THE SAME ROUTE 12.5 22069U22069U00051095 - NOPO TO HLANGANANI FROM IXOPO TAXI RANK TURN RIGHT INTO P312 ROAD AFTER 1 KM TURN LEFT INTO P23-1 ROAD AND ALTERNATIVE ROAD TO HLANGANANI, PSOT, P114, D295. PICKING AND DROPPING OF PASSENGERS ALONG THE ROUTE. RETURN ROUTE TO IXOPO USING THE SAME ROUT. 12.6 22069U22069U00051096 - NOPO TO LUFAFA FROM IXOPO TAXI RANK TURN RIGHT INTO P23-1 ROAD AFTER 15KM TURN RIGHT INTO D64 ROAD AND ALTERNATIVE ROAD INTO LUFAFA A3394 A3391 AND A3390 INTO LUFAFA PICKING AND DROPPING PASSENGERS ALONG THE ROUTE. RETURN TO IXOPO IS THE SAME ROUTE. 12.7 22069U22069U00051097 - IXOPO TO MADZIKANE FROM IXOPO TAXI RANK TURN RIGHT INTO P312 ROAD AFTER 15KM TURN LEFT INTO P231 ROAD ABOUT 30KM ON THE P231 ROAD TURN LEFT INTO P23 ROAD ABOUT 30KM ON THE P231 ROAD TURN LEFT FROM PS9 ROAD INTO CREIGHTON VILLAGE (PICKING AND DROPPING OF P322 ROAD ABOUT 30KM TO THE P231 ROAD TURN LEFT INTO P32 ROAD ABOUT 30KM ON P32 TO THE ROUTE. RETURN TO IXOPO IS SING THE SAME ROUTE AS FORWARD ROUTE. 12.8 22069U22069U00051098 - IXOPO TO MAHENLE FROM IXOPO TAXI RANK TURN RIGHT INTO P312 ROAD AFTER 1KM TURN LEFT INTO P2371 ROADAMD AFTER ABOUT 30KM TURN LEFT INTO P128 ROAD AFTER ABOUT 86KM ON P122 TURN LEFT INTO D380 ROAD 36KM TURN RIGHT INTO D724 ROAD TO MAHENLE. PICKING ND DROPPING OF PASSENGERS ALONG THE ROUTE RETURN TO IXOPO USING THE SAME ROUTE. 12.9 22069U22069U00051099 - IXOPO TO EMAZABEKWENI IXOPO TO SEMEZABEKWENI TURN RIGHT INTO P312 ROAD AFTER 1KM TURN LEFT INTO P2371 ROAD ABOUT 30KM TURN RIGHT INTO P112 ROAD ABOUT 30KM TURN RIGHT INTO P312 ROAD TURN RIGHT INTO P313 ROAD ABOUT 30KM TURN RIGHT INTO TO ROAD ABOUTE. RETURN TO MAKE THE ROUTE. RETU	12.4	22069U22069U00051094 - IXOPO TO EMASAMINI		
FROM IXOPO TAXI RANK TURN RIGHT INTO P312 ROAD AFTER 1 KM TURN LEFT INTO P23-1 ROAD AND ALTERNATIVE ROAD TO HLANGANANI,P507,P114,D295. PICKING AND DROPPING OF PASSENGERS ALONG THE ROUTE. RETURN ROUTE TO IXOPO USING THE SAME ROUTE. 20089U22069U00051096 - IXOPO TO LUFAFA FICKING AND DROPPING OF PASSENGERS ALONG THE ROUTE. RETURN TO IXOPO USING THE SAME ROUTE. 12.7 22069U22069U00051099 - IXOPO TO MADZIKANE. FROM IXOPO TAXI RANK TURN RIGHT INTO P312 ROAD AFTER 15KM TURN RIGHT INTO D64 ROAD AND ALTERNATIVE ROAD INTO LUFAFA A3394 A3391 AND A3390 INTO LUFAFA, PICKING AND DROPPING PASSENGERS ALONG THE ROUTE. RETURN TO IXOPO IS THE SAME ROUTE. FROM IXOPO TAXI RANK TURN RIGHT INTO P312 ROAD AFTER 15KM TURN LEFT INTO P231 ROAD ABOUT 30KM ON THE P231 ROAD TURN LEFT INT P122 ROAD AND 6KM INTO P46 ROAD TO P8-3 ROAD TURN LEFT FROM P89 ROAD INTO CREIGHTON VILLAGE (PICKING AND DROPPING OF PASSENGERS), PROCEEDING RINT D44 ROAD TO MADZIKANE LOCATION. PICKING AND DROPPING PASSINGERS ALONG THE ROUTE. RETURN TO IXOPO USING THE SAME ROUTE AS FORWARD ROUTE. 12.8 22069U22069U20051099 - IXOPO TO MAHEHLE FROM IXOPO TAXI RANK, TURN RIGHT INTO P312 ROAD AFTER 15KM TURN LEFT INTO D221 ROAD AND AFTER ABOUT 30KM TURN LEFT INTO P312 ROAD AFTER ABOUT 30KM TURN LEFT INTO D310 ROAD AFTER ABOUT 30KM TURN LEFT INTO P312 ROAD AFTER ABOUT 30KM TURN RIGHT INTO P312 ROAD FASSENGERS ALONG THE ROUTE. RETURN TO IXOPO USING THE SAME ROUTE. 12.9 22069U22069U00051099 - IXOPO TO NOKWEJA FROM IXOPO TAXI RANK TURN LEFT INTO P312 ROAD TURN INTO P408 ROAD ABOUT 3KM TO THE P5 ROAD TURN RIGHT INTO P312 ROAD TURN RIGHT INTO P320 ROAD DROPPING PASSENGERS ALONG THE ROUTE. RETURN TO IXOPO USING THE SAME ROUTE. 12.11 22069U22069U00051100 - IXOPO TO NOKWEJA FROM IXOPO TAXI RANK TURN LEFT INTO P312 ROAD TURN INTO P408 ROAD ABOUT 3KM TO THE P5 ROAD TURN RIGHT INTO D308 AND 5KM TURN INTO P408 ROAD ABOUT 3KM TURN RIGHT INTO D308 AND 5KM T		ROAD P507 INTO P531 TO HELLA ROAD OR D166 SODO STORE OR D232 GOY		
HLANGANANI, P507, P114, D295. PICKING AND DROPPING OF PASSENGERS ALONG THE ROUTE. RETURN ROUTE TO IXOPO USING THE SAME ROUT. 20069U22069U00051096 - IXOPO TO LUFAFA PROM IXOPO TAXI RANK TURN RIGHT INTO P23-1 ROAD AFTER 15KM TURN RIGHT INTO D64 ROAD AND ALTERNATIVE ROAD INTO LUFAFA A3394 A3391 AND A3390 INTO LUFAFA PICKING AND DROPPING PASSENGERS ALONG THE ROUTE. RETURN TO IXOPO IS THE SAME ROUTE. 22069U22069U00051097 - IXOPO TO MADZIKANE FROM IXOPO TAXI RANK TURN RIGHT INTO P912 ROAD AFTER 15KM TURN LEFT INTO P231 ROAD ABOUT 30KM ON THE P231 ROAD TURN LEFT INTP P122 ROAD AND 8KM INTO P46 ROAD TO P9-3 ROAD TURN LEFT FROM P89 ROAD INTO CREIGHTON VILLAGE (PICKING AND DROPPING OF PASSENGERS), RPOCEEDING INTO D141 ROAD TO MADZIKANE LOCATION. PICKING AND DROPPING PASSINGERS ALONG THE ROUTE. RETURN T IXOPO USING THE SAME ROUTE AS FORWARD ROUTE. 22069U22069U00051098 - IXOPO TO MAHEHLE FROM IXOPO TAXI RANK, TURN RIGHT INTO P312 ROAD AFTER 16KM TURN LEFT INTO D2321 ROADAMD AFTER ABOUT 30KM TURN LEFT INTO P32 ROAD AFTER ABOUT 30KM TURN LEFT INTO D310 ROAD AFTER ABOUT 50KM TURN LEFT INTO D310 ROAD AFTER ABOUT 50KM TURN RIGHT INTO P312 ROAD AFTER ABOUT 50KM TURN RIGHT INTO P312 ROAD FROM P312 ROAD FROM P312 ROAD TURN RIGHT INTO P22 ROAD ABOUT 30KM TURN RIGHT INTO P112 ROAD AFTER ABOUT 50KM TURN RIGHT INTO P312 ROAD FROM P312 ROAD TURN RIGHT INTO P222 ROAD ABOUT 30KM TURN RIGHT INTO P112 ROAD FROM P312 ROAD FROM P312 ROAD TURN RIGHT INTO P222 ROAD ABOUT 30KM TURN RIGHT INTO P312 ROAD FROM P312 ROAD FROM P312 ROAD TURN RIGHT INTO P222 ROAD ABOUT 30KM TURN RIGHT INTO P312 ROAD FROM P312 ROAD TURN RIGHT INTO P325 ROAD TURN RIGHT INTO P312 ROAD FROM P312 ROAD TURN RIGHT INTO D310 AND D309 ROAD TO NOKWEJA. PICKING AND DROPPING PASSENGERS ALONG THE ROUTE. RETURN TO NOKWEJA. PICKING AND DROPPING PASSENGERS ALONG THE ROUTE. RETURN TO NOKWEJA. PICKING AND DROPPING PASSENGERS ALONG THE ROUTE. RETURN TO D310 AND D309 ROAD TO NOKWEJA. PICKING AND DROPPING PASSENGERS ALONG THE ROUTE. RETURN TO P312 ROAD PROCEED ABOUT TOKM AND TURN LEFT	12.5	22069U22069U00051095 - IXOPO TO HLANGANANI		
12.6 22069U22069U00051996 - IXOPO TO LUFAFA FROM IXOPO TAXI RANK TURN RIGHT INTO P23-1 ROAD AFTER 15KM TURN RIGHT INTO D64 ROAD AND ALTERNATIVE ROAD INTO LUFAFA A3394 A3394 AND A3390 INTO LUFAFA PICKING AND DROPPING PASSENGERS ALONG THE ROUTE. RETURN TO IXOPO IS THE SAME ROUTE. 12.7 22069U22069U00051997 - IXOPO TO MADZIKANE FROM IXOPO TAXI RANK TURN RIGHT INTO P312 ROAD AFTER 1KM TURN LEFT INTO P231 ROAD ABOUT 30KM ON THE P231 ROAD TURN LEFT INTO P232 ROAD AND KIN INTO P46 ROAD TO P8-3 ROAD TURN LEFT INTO P231 ROAD ABOUT 30KM ON THE P231 ROAD TURN LEFT INTO P232 ROAD AND KIN INTO P46 ROAD TO P8-3 ROAD TURN LEFT FROM P89 ROAD INTO CREIGHTON VILLAGE (PICKING AND DROPPING OF PASSENGERS), PROCEEDING INTO D141 ROAD TO MADZIKANE LOCATION. PICKING AND DROPPING PASSNGERS ALONG THE ROUTE. RETURN T IXOPO USING THE SAME ROUTE AS FORWARD ROUTE. 12.8 22069U22069U00051098 - IXOPO TO MAHEHLE FROM IXOPO TAXI RANK, TURN RIGHT INTO P312 ROAD AFTER 1KM TURN LEFT INTO P2321 ROADAMD AFTER ABOUT 30KM TURN LEFT INTO P12 ROAD AFTER ABOUT 30KM TURN LEFT INTO D326 ROAD SKM TURN RIGHT INTO D724 ROAD TO MAHEHLE. PICKING ND DROPPING OF PASSENGERS ALONG THE ROUTE. RETURN TO IXOPO USING THE SAME ROUTE. 12.9 22069U22069U00051099 - IXOPO TO EMAZABEKWENI IXOPO TO EMAZABEKWENI TURN RIGHT INTO P312 ROAD FROM P 312 ROAD TURN RIGHT INTO P222 ROAD ABOUT 20KM TURN RIGHT INTO P112 ROAD ABOUT 8KM TURN RIGHT INTO A2350 ROAD OR LEFT INTO D360 ROAD PICKING AND DROPPING PASSENGERS ALONG THE ROUTE. RETURN TO IXOPO USING THE SAME ROUTE. 12.10 22069U22069U00051100 - IXOPO TO NOKWEJA FROM IXOPO TAXI RANK TURN LEFT INTO P312 ROAD TURN INTO P408 ROAD ABOUT 3KM TO THE P5 ROAD TURN RIGHT INTO D712 ROAD TURN INTO T408 ROAD ABOUT 3KM TO THE P5 ROAD TURN RIGHT INTO D712 ROAD TURN INTO T408 ROAD ABOUT 3KM TO THE P5 ROAD TURN RIGHT INTO D712 ROAD TURN INTO P408 ROAD ABOUT 3KM TO THE P5 ROAD TO NOKWEJA. PICKING AND DROPPING PASSENGERS ALONG THE ROUTE. RETURN TO IXOPO USING THE SAME ROUTE. 12.11 22069U22069U00051100 - IXOPO TO SANDANEZWE FARM FROM IXOPO TAXI RANK, T				
FROM IXOPO TAXI RANK TURN RIGHT INTO P23-1 ROAD AFTER 15KM TURN RIGHT INTO D64 ROAD AND ALTERNATIVE ROAD INTO LUFAFA A3394 A3391 AND A3390 INTO LUFAFA. PICKING AND DROPPING PASSENGERS ALONG THE ROUTE. RETURN TO IXOPO IS THE SAME ROUTE. 12.7 22069U22069U00051097 - IXOPO TO MADZIKANE FROM IXOPO TAXI RANK TURN RIGHT INTO P312 ROAD AFTER 1KM TURN LEFT INTO P231 ROAD ABOUT 30KM ON THE P231 ROAD TURN LEFT INTO P122 ROAD AND 6KM INTO P46 ROAD TO P8-3 ROAD TURN LEFT ROM P89 ROAD INTO CREIGHTON VILLAGE (PICKING AND DROPPING OF PASSENGERS), PROCEEDING RITO D141 ROAD TO MADZIKANE LOCATION. PICKING AND DROPPING PASSINGERS ALONG THE ROUTE. RETURN T IXOPO USING THE SAME ROUTE AS FORWARD ROUTE. 12.8 22069U22069U00051098 - IXOPO TO MAHEHLE FROM IXOPO TAXI RANK, TURN RIGHT INTO P312 ROAD AFTER 1KM TURN LEFT INTO P23?1 ROADAMD AFTER ABOUT 30KM TURN LEFT INTO P12 ROAD AFTER ABOUT 30KM TURN RIGHT INTO P12 ROAD ABOUT 30KM TURN RIGHT INTO 2343 ROAD OR LEFT INTO D360 ROAD TURN RIGHT INTO P222 ROAD ABOUT 20KM TURN RIGHT INTO P12 ROAD ABOUT 30KM TURN RIGHT INTO P12 ROAD OR LEFT INTO D312 ROAD TURN RIGHT INTO P222 ROAD ABOUT 20KM TURN RIGHT INTO P12 ROAD PASSENGERS ALONG THE ROUTE. RETURN TO INCOPO USING THE SAME ROUTE. 12.10 22069U222069U00051100 INOPO TO NOKWEJA FROM IXOPO TAXI RANK TURN LEFT INTO P12 ROAD PROCEED ABOUT 10KM AND TURN LEFT INTO P12 ROAD, PROCEED ABOUT 10KM AND TURN LEFT INTO P12 ROAD PROCEED ABOUT 10KM AND TURN LEFT INTO P12 ROAD PROCEED ABOUT 40KM TURN RIGHT INTO D308 AND 5KM TURN INTO D308 AND 5KM TURN RIGHT INTO P312 ROAD	100		LONG TH	HE ROUTE. RETURN ROUTE TO IXOPO USING THE SAME ROUTE.
12.7 22069U22069U00051097 - IXOPO TO MADZIKANE FROM IXOPO TAXI RANK TURN RIGHT INTO P312 ROAD AFTER 1KM TURN LEFT INTO P231 ROAD ABOUT 30KM ON THE P231 ROAD TURN LEFT INTO P232 ROAD AND 8KM INTO P48 ROAD TO P9-3 ROAD TURN LEFT FROM P89 ROAD INTO CREIGHTON VILLAGE (PICKING AND DROPPING OF PASSENGERS), PROCEEDING INTO D141 ROAD TO MADZIKANE LOCATION. PICKING AND DROPPING OF PASSENGERS), PROCEEDING INTO D141 ROAD TO MADZIKANE LOCATION. PICKING AND DROPPING PASSENGERS ALONG THE ROUTE. RETURN T IXOPO USING THE SAME ROUTE AS FORWARD ROUTE. 12.8 22069U22069U00051098 - IXOPO TO MAHEHLE FROM IXOPO TAXI RANK, TURN RIGHT INTO P312 ROAD AFTER 1KM TURN LEFT INTO P23°1 ROADAMD AFTER ABOUT 30KM TURN LEFT INTO P12 ROAD AFTER ABOUT 8KM ON P122 TURN LEFT INTO D380 ROAD 3KM TURN RIGHT INTO D724 ROAD TO MAHEHLE. PICKING ND DROPPING OF PASSENGERS ALONG THE ROUTE. RETURN TO IXOPO USING THE SAME ROUTE. 12.9 22069U22069U00051099 - IXOPO TO EMAZABEKWENI IXOPO TO EMAZABEKWENI TURN RIGHT INTO P312 ROAD FROM P 312 ROAD TURN RIGHT INTO P222 ROAD ABOUT 20KM TURN RIGHT INTO P112 ROAD ABOUT 8KM TURN RIGHT INTO P312 ROAD OR DAD FROM P 312 ROAD TURN RIGHT INTO P222 ROAD ABOUT 20KM TURN RIGHT INTO P112 ROAD ROUTE. 12.10 22069U22069U00051109 - IXOPO TO NOKWEJA FROM IXOPO TAXI RANK TURN LEFT INTO P312 ROAD TURN INTO P498 ROAD ABOUT 3KM TO THE PS ROAD TURN RIGHT AND PROCEED ABOUT 10KM AND TURN LEFT INTO P112 ROAD PROCEED ABOUT 10KM AND TURN LEFT INTO P112 ROAD PROCEED ABOUT 10KM AND TURN LEFT INTO P112 ROAD PROCEED ABOUT 10KM AND TURN LEFT INTO P112 ROAD PROCEED ABOUT 10KM AND TURN LEFT INTO P112 ROAD PROCEED ABOUT 10KM AND TURN LEFT INTO D310 AND D309 ROAD TO NOKWEJA. PICKING AND DROPPING PASSENGERS ALONG THE ROUTE. RETURN TO IXOPO USING THE SAME ROUTE. 12.11 22069U22069U00051102 - IXOPO TO SANDANEZWE FARM FROM IXOPO TAXI RANK TURN RIGHT INTO P312 ROAD AND TURN LEFT INTO D310 AND D309 ROAD TO NOKWEJA. PICKING AND DROPPING PASSENGERS ALONG THE ROUTE. RETURN TO IXOPO USING THE SAME ROUTE. 12.12 22069U2206BUS0051101 - IXOPO TO RICHMOND FROM IXOP	12.6			
FROM IXOPO TAXI RANK TURN RIGHT INTO P312 ROAD AFTER 1KM TURN LEFT INTO P231 ROAD ABOUT 30KM ON THE P231 ROAD TURN LEFT INTO P122 ROAD AND 8KM INTO P48 ROAD TO P8-3 ROAD TURN LEFT FROM P89 ROAD INTO CREIGHTON VILLAGE (PICKING AND DROPPING OF PASSENGERS), PROCEEDING INTO D141 ROAD TO MADIZIKANE LOCATION. PICKING AND DROPPING PASSNGERS ALONG THE ROUTE. RETURN T IXOPO USING THE SAME ROUTE AS FORWARD ROUTE. 12.8 12.8 12.8 12.8 12.8 12.8 12.8 12.9				
P122 ROAD AND 6KM INTO P46 ROAD TO P8-3 ROAD TURN LEFT FROM P89 ROAD INTO CREIGHTON VILLAGE (PICKING AND DROPPING OF PASSENGERS), PROCEEDING INTO D141 ROAD TO MADZIKANE LOCATION. PICKING AND DROPPING PASSNGERS ALONG THE ROUTE. RETURN T IXOPO USING THE SAME ROUTE AS FORWARD ROUTE. 12.8 22069U22069U20051098 - IXOPO TO MAHEHLE FROM IXOPO TAXI RANK, TURN RIGHT INTO P312 ROAD AFTER 1KM TURN LEFT INTO P23?1 ROADAMD AFTER ABOUT 30KM TURN LEFT INTO P12. ROAD AFTER ABOUT 30KM TURN LEFT INTO D380 ROAD 3KM TURN RIGHT INTO D724 ROAD TO MAHEHLE. PICKING ND DROPPING OF PASSENGERS ALONG THE ROUTE. RETURN TO IXOPO USING THE SAME ROUTE. 12.9 22069U22069U00051099 - IXOPO TO EMAZABEKWENI IXOPO TO EMAZABEKWENI TURN RIGHT INTO P312 ROAD FROM P 312 ROAD TURN RIGHT INTO P222 ROAD ABOUT 20KM TURN RIGHT INTO P112 ROAD ABOUT 8KM TURN RIGHT INTO P312 ROAD OR LEFT INTO D960 ROAD.PICKING AND DROPPING PASSENGERS ALONG THE ROUTE. RETUN IXOPO USING THE SAME ROUTE. 12.10 22069U22069U00051100 - IXOPO TO NOKWEJA FROM IXOPO TAXI RANK TURN LEFT INTO P312 ROAD TURN INTO P408 ROAD ABOUT 3KM TO THE P5 ROAD TURN RIGHT AND PROCEED ABOUT 10KM AND TURN LEFT INTO P112 ROAD, PROCEED ABOUT 10KM AND TURN LEFT INTO P112 ROAD, PROCEED ABOUT 10KM AND TURN LEFT INTO P112 ROAD, PROCEED ABOUT 10KM AND TURN LEFT INTO P112 ROAD, PROCEED ABOUT 10KM AND TURN LEFT INTO P112 ROAD, PROCEED ABOUT 10KM AND TURN LEFT INTO P112 ROAD AND TURN LEFT INTO D310 AND D309 ROAD TO NOKWEJA. PICKING AND DROPPING PASSENGERS ALONG THE ROUTE. RETURN TO IXOPO USING THE SAME ROUTE. 12.11 22069U22069U00051102 - IXOPO TO SANDANEZWE FARM FROM IXOPO TAXI RANK, TURN RIGHT INTO P312 ROAD AND TURN LEFT INTO P23-1 ROAD ABOUT 40KM TURN RIGHT INTO D308 AND 5KM TURN LINTO D318 TO SANDANEZWE FARM. NO PICKING AND DROPPING PASSENGERS ALONG THE ROUTE. RETURN TO IXOPO USING THE SAME ROUTE. 12.12 22069U22069U00051103 - IXOPO TO SANDANEZWE FARM FROM IXOPO TAXI RANK TURN RIGHT INTO P312 ROAD AND TURN LEFT INTO R56 CROSSING UMKOMAAS RIVER BRIDGE INTO RICHMOND, THORNYLLLE INTO DUBBAN ROAD, INTO N3, P	12.7	22069U22069U00051097 - IXOPO TO MADZIKANE		
12.8 22069U22069U00051098 - IXOPO TO MAHEHLE FROM IXOPO TAXI RANK, TURN RIGHT INTO P312 ROAD AFTER 1KM TURN LEFT INTO P23?1 ROADAMD AFTER ABOUT 30KM TURN LEFT INTO P30 ROAD 3KM TURN RIGHT INTO D724 ROAD TO MAHEHLE. PICKING ND DROPPING OF PASSENGERS ALONG THE ROUTE. RETURN TO IXOPO USING THE SAME ROUTE. 12.9 22069U22069U00051099 - IXOPO TO EMAZABEKWENI IXOPO TO EMAZABEKWENI TURN RIGHT INTO P312 ROAD FROM P 312 ROAD TURN RIGHT INTO P222 ROAD ABOUT 20KM TURN RIGHT INTO P112 ROAD ABOUT 3KM TURN RIGHT INTO A2350 ROAD OR LEFT INTO D960 ROAD.PICKING AND DROPPING PASSENGERS ALONG THE ROUTE. RETURN IXOPO USING THE SAME ROUTE. 12.10 22069U22069U00051100 - IXOPO TO NOKWEJA FROM IXOPO TAXI RANK TURN LEFT INTO P312 ROAD TURN INTO P408 ROAD ABOUT 3KM TO THE P5 ROAD TURN RIGHT AND PROCEED ABOUT 10KM AND TURN LEFT INTO P112 ROAD, PROCEED ABOUT 10KM AND TURN LEFT INTO P112 ROAD, PROCEED ABOUT 10KM AND TURN LEFT INTO P112 ROAD, PROCEED ABOUT 10KM AND TURN LEFT INTO D310 AND D309 ROAD TO NOKWEJA. PICKING AND DROPP PASSENGERS ALONG THE ROUTE. RETURN TO IXOPO USING THE SAME ROUTE. 12.11 22069U22069U00051102 - IXOPO TO SANDANEZWE FARM FROM IXOPO TAXI RANK, TURN RIGHT INTO P312 ROAD AND TURN LEFT INTO P23-1 ROAD ABOUT 40KM TURN RIGHT INTO D308 AND 5KM TURN I INTO D818 TO SANDANEZWE FARM. NO PICKING AND DROPPING PASSENGERS ALONG THE ROUTE. RETURN TO IXOPO USING THE SAME ROUTE. 12.12 22069U22069U00051101 - IXOPO TO RICHMOND FROM IXOPO TAXI RANK TURN RIGHT INTO P312 RATE RIKM TURN LEFT INTO R56 CROSSING UMKOMAAS RIVER BRIDGE INTO RICHMOND AND PROCEED TO SHEPTONE STREET AND NELSON STREET TAXI RANKS. NO PICKING AND DROPPING PASSENGERS ALONG THE ROUTE. RETURN TIXOPO USING THE SAME ROUTE. 12.13 22069U22066L510051133 - IXOPO TO RICHMOND STREET TAXI RANKS. NO PICKING AND DROPPING PASSENGERS ALONG THE ROUTE. RETURN TIXOPO USING THE SAME ROUTE. 12.14 22069U2206L510051133 - IXOPO TO UMZIMKULU TAXI RANK TO DURBAN. FROM IXOPO TAXI RANK TURN RIGHT INTO P312 ROAD AFTER 2KM TURN INTO P408 ROAD AND TURN RIGHT INTO P5-1 ROAD AND PROCEED TO UND EX		P122 ROAD AND 6KM INTO P46 ROAD TO P8-3 ROAD TURN LEFT FROM P89 F	ROAD IN	TO CREIGHTON VILLAGE (PICKING AND DROPPING OF
FROM IXOPO TAXI RANK, TURN RIGHT INTO P312 ROAD AFTER 1KM TURN LEFT INTO P23?1 ROADAMD AFTER ABOUT 30KM TURN LEFT INTO P12. ROAD AFTER ABOUT 8KM ON P122 TURN LEFT INTO D380 ROAD 3KM TURN RIGHT INTO D724 ROAD TO MAHEHLE. PICKING ND DROPPING OF PASSENGERS ALONG THE ROUTE. RETURN TO IXOPO USING THE SAME ROUTE. 12.9 22069U22069U00051099 - IXOPO TO EMAZABEKWENI IXOPO TO EMAZABEKWENI TURN RIGHT INTO P312 ROAD FROM P 312 ROAD TURN RIGHT INTO P222 ROAD ABOUT 20KM TURN RIGHT INTO P112 ROAD ABOUT 8KM TURN RIGHT INTO A2350 ROAD OR LEFT INTO D960 ROAD.PICKING AND DROPPING PASSENGERS ALONG THE ROUTE. RETUN IXOPO USING THE SAME ROUTE. 12.10 22069U22069U00051100 - IXOPO TO NOKWEJA FROM IXOPO TAXI RANK TURN LEFT INTO P312 ROAD TURN INTO P408 ROAD ABOUT 3KM TO THE P5 ROAD TURN RIGHT AND PROCEED ABOUT 10KM AND TURN LEFT INTO P112 ROAD, PROCEED ABOUT 10KM AND TURN LEFT INTO D112 ROAD.PROCEED ABOUT 10KM AND TURN LEFT INTO D112 ROAD.PROCEED ABOUT 10KM AND TURN LEFT INTO D310 AND D309 ROAD TO NOKWEJA. PICKING AND DROPP PASSENGERS ALONG THE ROUTE. RETURN TO IXOPO USING THE SAME ROUTE. 12.11 22069U22069U00051102 - IXOPO TO SANDANEZWE FARM FROM IXOPO TAXI RANK, TURN RIGHT INTO P312 ROAD AND TURN LEFT INTO P23-1 ROAD ABOUT 40KM TURN RIGHT INTO D308 AND 5KM TURN LINTO D318 TO SANDANEZWE FARM. NO PICKING AND DROPPING PASSENGERS ALONG THE ROUTE. RETURN TO IXOPO USING THE SAME ROUTE 12.12 2699U2206AJ0051101 - IXOPO TO RICHMOND PROCEED TO SHEPTONE STREET AND NELSON STREET TAXI RANKS. NO PICKING AND DROPPING PASSENGERS ALONG THE ROUTE. RETURN TO IXOPO USING THE ROUTE. INTO OLD DUTCH ROAD, LEFT INTO MARKET STREET, PASS BEREA RAILWAY STAT LEFT INTO WEST STREET, LEFT INTO BROOK STRE	12.0			
PASSENGERS ALONG THE ROUTE. RETURN TO IXOPO USING THE SAME ROUTE. 12.9	12.8			
12.9 22069U22069U00051099 - IXOPO TO EMAZABEKWENI IXOPO TO EMAZABEKWENI TURN RIGHT INTO P312 ROAD FROM P 312 ROAD TURN RIGHT INTO P222 ROAD ABOUT 20KM TURN RIGHT INTO P112 ROAD ABOUT 8KM TURN RIGHT INTO A2350 ROAD OR LEFT INTO D960 ROAD.PICKING AND DROPPING PASSENGERS ALONG THE ROUTE. RETUN IXOPO USING THE SAME ROUTE. 12.10 22069U22069U00051100 - IXOPO TO NOKWEJA FROM IXOPO TAXI RANK TURN LEFT INTO P312 ROAD. TURN INTO P408 ROAD ABOUT 3KM TO THE P5 ROAD TURN RIGHT AND PROCEED ABOUT 10KM AND TURN LEFT INTO P112 ROAD. PROCEED ABOUT 10KM AND TURN LEFT INTO P312 ROAD. PROCEED ABOUT 10KM AND TURN LEFT INTO P312 ROAD. PROCEED ABOUT 10KM AND TURN LEFT INTO P310 AND D309 ROAD TO NOKWEJA. PICKING AND DROPPASSENGERS ALONG THE ROUTE. RETURN TO IXOPO USING THE SAME ROUTE. 12.11 22069U22069U00051102 - IXOPO TO SANDANEZWE FARM. FROM IXOPO TAXI RANK, TURN RIGHT INTO P312 ROAD AND TURN LEFT INTO P23-1 ROAD ABOUT 40KM TURN RIGHT INTO D308 AND 5KM TURN I INTO D818 TO SANDANEZWE FARM. NO PICKING AND DROPPING PASSENGERS ALONG THE ROUTE. RETURN TO IXOPO USING THE SAME ROUTE. 12.12 22069U2206A010051101 - IXOPO TO RICHMOND PROCEED TO SHEPTONE STREET AND NELSON STREET TAXI RANKS. NO PICKING AND DROPPING PASSENGERS ALONG THE ROUTE. RETURN TO IXOPO USING THE ROUTE. RETURN TO IXOPO USING THE SAME ROUTE. 12.13 22069U2206LS10051133 - IXOPO TAXI RANK TO DURBAN. FROM IXOPO RANK, TURN RIGHT INTO P312 ROAD, TURN TO LEFT P5-2 ROAD (R 56) CROSSING UMKOMAAS RIVER BRIDGE; PASS RICHMOND, THORNVILLE INTO DURBAN ROAD, INTO NS, PASS TOLLGATE, INTO OLD DUTCH ROAD, LEFT INTO MARKET STREET, LEFT INTO BROOK STREET RANK 688. OFFLOAD LOAD AND RETURN ALONG FORWARD ROUTE IN REVERSE. 12.14 22069U3202D410051093 - IXOPO TO UMZIMKULU FROM IXOPO TAXI RANK TURN THE LEFT INTO P312 ROAD AFTER 2KM TURN INTO P408 ROAD AND TURN RIGHT INTO P5-1 ROAD AND PROCEED TUN LEFT INTO UMZIMKULU TAXI RANK. PICKING AND DROPPING OF PASSENGERS ALONG THE ROUTE. RETURN ROUTE TO IXOPO USING THE S		ROAD AFTER ABOUT 8KM ON P122 TURN LEFT INTO D380 ROAD 3KM TURN I	RIGHT IN	TO D724 ROAD TO MAHEHLE. PICKING ND DROPPING OF
IXOPO TO EMAZABEKWENI TURN RIGHT INTO P312 ROAD FROM P 312 ROAD TURN RIGHT INTO P222 ROAD ABOUT 20KM TURN RIGHT INTO P112 ROAD ABOUT 8KM TURN RIGHT INTO A2350 ROAD OR LEFT INTO D960 ROAD.PICKING AND DROPPING PASSENGERS ALONG THE ROUTE. RETUN IXOPO USING THE SAME ROUTE. 12.10 22069U22069U00051100 - IXOPO TO NOKWEJA FROM IXOPO TAXI RANK TURN LEFT INTO P312 ROAD TURN INTO P408 ROAD ABOUT 3KM TO THE P5 ROAD TURN RIGHT AND PROCEED ABOUT 10KM AND TURN LEFT INTO P112 ROAD, PROCEED ABOUT 10KM AND TURN LEFT INTO D310 AND D309 ROAD TO NOKWEJA. PICKING AND DROPP PASSENGERS ALONG THE ROUTE. RETURN TO IXOPO USING THE SAME ROUTE. 12.11 22069U22069U000051102 - IXOPO TO SANDANEZWE FARM FROM IXOPO TAXI RANK, TURN RIGHT INTO P312 ROAD AND TURN LEFT INTO P23-1 ROAD ABOUT 40KM TURN RIGHT INTO D308 AND 5KM TURN I INTO D818 TO SANDANEZWE FARM. NO PICKING AND DROPPING PASSENGERS ALONG THE ROUTE. RETURN TO IXOPO USING THE SAME ROUTE 12.12 22069U2206A010051101 - IXOPO TO RICHMOND FROM IXOPO TAXI RANK TURN RIGHT INTO P312 AFTER 1KM TURN LEFT INTO R56 CROSSING UMKOMAAS RIVER BRIDGE INTO RICHMOND AND PROCEED TO SHEPTONE STREET AND NELSON STREET TAXI RANKS. NO PICKING AND DROPPING PASSENGERS ALONG THE ROUTE. RETURN T IXOPO USING THE SAME ROUTE. 12.13 22069U2206LS10051133 - IXOPO TAXI RANK TO DURBAN. FROM IXOPO RANK, TURN RIGHT INTO P312 ROAD, TURN TO LEFT P5-2 ROAD (R 56) CROSSING UMKOMAAS RIVER BRIDGE; PASS RICHMOND, THORNVILLE INTO DURBAN ROAD, INTO N3, PASS TOLL GATE, INTO OLD DUTCH ROAD, LEFT INTO MARKET STREET, PASS BEREA RAILWAY STAT LEFT INTO WEST STREET, LEFT INTO BROOK STREET RANK 68B. OFFLOAD LOAD AND RETURN ALONG FORWARD ROUTE IN REVERSE. 12.14 22069U3202D410051093 - IXOPO TO UMZIMKULU FROM IXOPO TAXI RANK TURN THE LEFT INTO P312 ROAD AFTER 2KM TURN INTO P408 ROAD AND TURN RIGHT INTO P5-1 ROAD AND PROCEED TUN LEFT INTO UMZIMKULU TAXI RANK. PICKING AND DROPPING OF PASSENGERS ALONG THE ROUTE. RETURN ROUTE TO IXOPO USING THE S	10.0		OUTE.	
ROAD ABOUT 8KM TURN RIGHT INTO A2350 ROAD OR LEFT INTO D960 ROAD.PICKING AND DROPPING PASSENGERS ALONG THE ROUTE. RETUN IXOPO USING THE SAME ROUTE. 12.10 22069U22069U00051100 - IXOPO TO NOKWEJA FROM IXOPO TAXI RANK TURN LEFT INTO P312 ROAD TURN INTO P408 ROAD ABOUT 3KM TO THE P5 ROAD TURN RIGHT AND PROCEED ABOUT 10KM AND TURN LEFT INTO D112 ROAD, PROCEED ABOUT 10KM AND TURN LEFT INTO D310 AND D309 ROAD TO NOKWEJA. PICKING AND DROPP PASSENGERS ALONG THE ROUTE. RETURN TO IXOPO USING THE SAME ROUTE. 12.11 22069U22069U00051102 - IXOPO TO SANDANEZWE FARM FROM IXOPO TAXI RANK, TURN RIGHT INTO P312 ROAD AND TURN LEFT INTO P23-1 ROAD ABOUT 40KM TURN RIGHT INTO D308 AND 5KM TURN INTO D818 TO SANDANEZWE FARM. NO PICKING AND DROPPING PASSENGERS ALONG THE ROUTE. RETURN TO IXOPO USING THE SAME ROUTE. 12.12 22069U2206A010051101 - IXOPO TO RICHMOND FROM IXOPO TAXI RANK TURN RIGHT INTO P312 AFTER 1KM TURN LEFT INTO R56 CROSSING UMKOMAAS RIVER BRIDGE INTO RICHMOND AND PROCEED TO SHEPTONE STREET AND NELSON STREET TAXI RANKS. NO PICKING AND DROPPING PASSENGERS ALONG THE ROUTE. RETURN TIXOPO USING THE SAME ROUTE. 12.13 22069U2206LS10051133 - IXOPO TAXI RANK TO DURBAN. FROM IXOPO RANK, TURN RIGHT INTO P312 ROAD, TURN TO LEFT P5-2 ROAD (R 56) CROSSING UMKOMAAS RIVER BRIDGE; PASS RICHMOND, THORNVILLE INTO DURBAN ROAD, INTO N3, PASS TOLLGATE, INTO OLD DUTCH ROAD, LEFT INTO MARKET STREET, PASS BEREA RAILWAY STAT LEFT INTO WEST STREET, LEFT INTO BROOK STREET RANK 68B. OFFLOAD LOAD AND RETURN ALONG FORWARD ROUTE IN REVERSE. 12.14 22069U3202D410051093 - IXOPO TO UMZIMKULU FROM IXOPO TAXI RANK TURN THE LEFT INTO P312 ROAD AFTER 2KM TURN INTO P408 ROAD AND TURN RIGHT INTO P5-1 ROAD AND PROCEED TUN LEFT INTO UMZIMKULU TAXI RANK. PICKING AND DROPPING OF PASSENGERS ALONG THE ROUTE. RETURN ROUTE TO IXOPO USING THE S	12.9			
FROM IXOPO TAXI RANK TURN LEFT INTO P312 ROAD TURN INTO P408 ROAD ABOUT 3KM TO THE P5 ROAD TURN RIGHT AND PROCEED ABOUT 10KM AND TURN LEFT INTO D310 AND D309 ROAD TO NOKWEJA. PICKING AND DROPE PASSENGERS ALONG THE ROUTE. RETURN TO IXOPO USING THE SAME ROUTE. 12.11 22069U22069U00051102 - IXOPO TO SANDANEZWE FARM FROM IXOPO TAXI RANK, TURN RIGHT INTO P312 ROAD AND TURN LEFT INTO P23-1 ROAD ABOUT 40KM TURN RIGHT INTO D308 AND 5KM TURN LINTO D818 TO SANDANEZWE FARM. NO PICKING AND DROPPING PASSENGERS ALONG THE ROUTE. RETURN TO IXOPO USING THE SAME ROUTE 12.12 22069U2206A010051101 - IXOPO TO RICHMOND FROM IXOPO TAXI RANK TURN RIGHT INTO P312 AFTER 1KM TURN LEFT INTO R56 CROSSING UMKOMAAS RIVER BRIDGE INTO RICHMOND AND PROCEED TO SHEPTONE STREET AND NELSON STREET TAXI RANKS. NO PICKING AND DROPPING PASSENGERS ALONG THE ROUTE. RETURN T IXOPO USING THE SAME ROUTE. 12.13 22069U2206LS10051133 - IXOPO TAXI RANK TO DURBAN. FROM IXOPO RANK, TURN RIGHT INTO P312 ROAD, TURN TO LEFT P5-2 ROAD (R 56) CROSSING UMKOMAAS RIVER BRIDGE; PASS RICHMOND, THORNVILLE INTO DURBAN ROAD, INTO N3, PASS TOLLGATE, INTO OLD DUTCH ROAD, LEFT INTO MARKET STREET, PASS BEREA RAILWAY STAT LEFT INTO DURBAN ROAD, INTO N3, PASS TOLLGATE, INTO OLD DUTCH ROAD, LEFT INTO MARKET STREET, PASS BEREA RAILWAY STAT LEFT INTO WEST STREET, LEFT INTO BROOK STREET RANK 68B. OFFLOAD LOAD AND RETURN ALONG FORWARD ROUTE IN REVERSE. 12.14 22069U3202D410051093 - IXOPO TO UMZIMKULU FROM IXOPO TAXI RANK TURN THE LEFT INTO P312 ROAD AFTER 2KM TURN INTO P408 ROAD AND TURN RIGHT INTO P5-1 ROAD AND PROCEED TUN LEFT INTO UMZIMKULU TAXI RANK. PICKING AND DROPPING OF PASSENGERS ALONG THE ROUTE. RETURN ROUTE TO IXOPO USING THE S		ROAD ABOUT 8KM TURN RIGHT INTO A2350 ROAD OR LEFT INTO D960 ROAD		
10KM AND TURN LEFT INTO P112 ROAD, PROCEED ABOUT 10KM AND TURN LEFT INTO D310 AND D309 ROAD TO NOKWEJA. PICKING AND DROPP PASSENGERS ALONG THE ROUTE. RETURN TO IXOPO USING THE SAME ROUTE. 12.11 22069U22069U00051102 - IXOPO TO SANDANEZWE FARM FROM IXOPO TAXI RANK, TURN RIGHT INTO P312 ROAD AND TURN LEFT INTO P23-1 ROAD ABOUT 40KM TURN RIGHT INTO D308 AND 5KM TURN I INTO D818 TO SANDANEZWE FARM. NO PICKING AND DROPPING PASSENGERS ALONG THE ROUTE. RETURN TO IXOPO USING THE SAME ROUTE 12.12 22069U2206A010051101 - IXOPO TO RICHMOND FROM IXOPO TAXI RANK TURN RIGHT INTO P312 AFTER 1KM TURN LEFT INTO R56 CROSSING UMKOMAAS RIVER BRIDGE INTO RICHMOND AND PROCEED TO SHEPTONE STREET AND NELSON STREET TAXI RANKS. NO PICKING AND DROPPING PASSENGERS ALONG THE ROUTE. RETURN T IXOPO USING THE SAME ROUTE. 12.13 22069U2206LS10051133 - IXOPO TAXI RANK TO DURBAN. FROM IXOPO RANK, TURN RIGHT INTO P312 ROAD, TURN TO LEFT P5-2 ROAD (R 56) CROSSING UMKOMAAS RIVER BRIDGE; PASS RICHMOND, THORNVILLE INTO DURBAN ROAD, INTO N3, PASS TOLLGATE, INTO OLD DUTCH ROAD, LEFT INTO MARKET STREET, PASS BEREA RAILWAY STAT LEFT INTO WEST STREET, LEFT INTO BROOK STREET RANK 68B. OFFLOAD LOAD AND RETURN ALONG FORWARD ROUTE IN REVERSE. 12.14 22069U3202D410051093 - IXOPO TO UMZIMKULU FROM IXOPO TAXI RANK TURN THE LEFT INTO P312 ROAD AFTER 2KM TURN INTO P408 ROAD AND TURN RIGHT INTO P5-1 ROAD AND PROCEED TUN LEFT INTO UMZIMKULU TAXI RANK. PICKING AND DROPPING OF PASSENGERS ALONG THE ROUTE. RETURN ROUTE TO IXOPO USING THE S	12.10	22069U22069U00051100 - IXOPO TO NOKWEJA		
FROM IXOPO TAXI RANK, TURN RIGHT INTO P312 ROAD AND TURN LEFT INTO P23-1 ROAD ABOUT 40KM TURN RIGHT INTO D308 AND 5KM TURN I INTO D818 TO SANDANEZWE FARM. NO PICKING AND DROPPING PASSENGERS ALONG THE ROUTE. RETURN TO IXOPO USING THE SAME ROUTE 12.12 22069U2206A010051101 - IXOPO TO RICHMOND FROM IXOPO TAXI RANK TURN RIGHT INTO P312 AFTER 1KM TURN LEFT INTO R56 CROSSING UMKOMAAS RIVER BRIDGE INTO RICHMOND AND PROCEED TO SHEPTONE STREET AND NELSON STREET TAXI RANKS. NO PICKING AND DROPPING PASSENGERS ALONG THE ROUTE. RETURN T IXOPO USING THE SAME ROUTE. 12.13 22069U2206LS10051133 - IXOPO TAXI RANK TO DURBAN. FROM IXOPO RANK, TURN RIGHT INTO P312 ROAD, TURN TO LEFT P5-2 ROAD (R 56) CROSSING UMKOMAAS RIVER BRIDGE; PASS RICHMOND, THORNVILLE INTO DURBAN ROAD, INTO N3, PASS TOLLGATE, INTO OLD DUTCH ROAD, LEFT INTO MARKET STREET, PASS BEREA RAILWAY STAT LEFT INTO WEST STREET, LEFT INTO BROOK STREET RANK 68B. OFFLOAD LOAD AND RETURN ALONG FORWARD ROUTE IN REVERSE. 12.14 22069U3202D410051093 - IXOPO TO UMZIMKULU FROM IXOPO TAXI RANK TURN THE LEFT INTO P312 ROAD AFTER 2KM TURN INTO P408 ROAD AND TURN RIGHT INTO P5-1 ROAD AND PROCEED TUN LEFT INTO UMZIMKULU TAXI RANK. PICKING AND DROPPING OF PASSENGERS ALONG THE ROUTE. RETURN ROUTE TO IXOPO USING THE S		10KM AND TURN LEFT INTO P112 ROAD, PROCEED ABOUT 10KM AND TURN	LEFT IN	
 INTO D818 TO SANDANEZWE FARM. NO PICKING AND DROPPING PASSENGERS ALONG THE ROUTE. RETURN TO IXOPO USING THE SAME ROUTE 12.12 22069U2206A010051101 - IXOPO TO RICHMOND FROM IXOPO TAXI RANK TURN RIGHT INTO P312 AFTER 1KM TURN LEFT INTO R56 CROSSING UMKOMAAS RIVER BRIDGE INTO RICHMOND AND PROCEED TO SHEPTONE STREET AND NELSON STREET TAXI RANKS. NO PICKING AND DROPPING PASSENGERS ALONG THE ROUTE. RETURN T IXOPO USING THE SAME ROUTE. 12.13 22069U2206LS10051133 - IXOPO TAXI RANK TO DURBAN. FROM IXOPO RANK, TURN RIGHT INTO P312 ROAD, TURN TO LEFT P5-2 ROAD (R 56) CROSSING UMKOMAAS RIVER BRIDGE; PASS RICHMOND, THORNVILLE INTO DURBAN ROAD, INTO N3, PASS TOLLGATE, INTO OLD DUTCH ROAD, LEFT INTO MARKET STREET, PASS BEREA RAILWAY STAT LEFT INTO WEST STREET, LEFT INTO BROOK STREET RANK 68B. OFFLOAD LOAD AND RETURN ALONG FORWARD ROUTE IN REVERSE. 12.14 22069U3202D410051093 - IXOPO TO UMZIMKULU FROM IXOPO TAXI RANK TURN THE LEFT INTO P312 ROAD AFTER 2KM TURN INTO P408 ROAD AND TURN RIGHT INTO P5-1 ROAD AND PROCEED TUN LEFT INTO UMZIMKULU TAXI RANK. PICKING AND DROPPING OF PASSENGERS ALONG THE ROUTE. RETURN ROUTE TO IXOPO USING THE S 	12.11	22069U22069U00051102 - IXOPO TO SANDANEZWE FARM		
FROM IXOPO TAXI RANK TURN RIGHT INTO P312 AFTER 1KM TURN LEFT INTO R56 CROSSING UMKOMAAS RIVER BRIDGE INTO RICHMOND AND PROCEED TO SHEPTONE STREET AND NELSON STREET TAXI RANKS. NO PICKING AND DROPPING PASSENGERS ALONG THE ROUTE. RETURN T IXOPO USING THE SAME ROUTE. 12.13 22069U2206LS10051133 - IXOPO TAXI RANK TO DURBAN. FROM IXOPO RANK, TURN RIGHT INTO P312 ROAD, TURN TO LEFT P5-2 ROAD (R 56) CROSSING UMKOMAAS RIVER BRIDGE; PASS RICHMOND, THORNVILLE INTO DURBAN ROAD, INTO N3, PASS TOLLGATE, INTO OLD DUTCH ROAD, LEFT INTO MARKET STREET, PASS BEREA RAILWAY STAT LEFT INTO WEST STREET, LEFT INTO BROOK STREET RANK 68B. OFFLOAD LOAD AND RETURN ALONG FORWARD ROUTE IN REVERSE. 12.14 22069U3202D410051093 - IXOPO TO UMZIMKULU FROM IXOPO TAXI RANK TURN THE LEFT INTO P312 ROAD AFTER 2KM TURN INTO P408 ROAD AND TURN RIGHT INTO P5-1 ROAD AND PROCEED TUN LEFT INTO UMZIMKULU TAXI RANK. PICKING AND DROPPING OF PASSENGERS ALONG THE ROUTE. RETURN ROUTE TO IXOPO USING THE S				
PROCEED TO SHEPTONE STREET AND NELSON STREET TAXI RANKS. NO PICKING AND DROPPING PASSENGERS ALONG THE ROUTE. RETURN T IXOPO USING THE SAME ROUTE. 12.13 22069U2206LS10051133 - IXOPO TAXI RANK TO DURBAN. FROM IXOPO RANK, TURN RIGHT INTO P312 ROAD, TURN TO LEFT P5-2 ROAD (R 56) CROSSING UMKOMAAS RIVER BRIDGE; PASS RICHMOND, THORNVILLE INTO DURBAN ROAD, INTO N3, PASS TOLLGATE, INTO OLD DUTCH ROAD, LEFT INTO MARKET STREET, PASS BEREA RAILWAY STAT LEFT INTO WEST STREET, LEFT INTO BROOK STREET RANK 68B. OFFLOAD LOAD AND RETURN ALONG FORWARD ROUTE IN REVERSE. 12.14 22069U3202D410051093 - IXOPO TO UMZIMKULU FROM IXOPO TAXI RANK TURN THE LEFT INTO P312 ROAD AFTER 2KM TURN INTO P408 ROAD AND TURN RIGHT INTO P5-1 ROAD AND PROCEED TUN LEFT INTO UMZIMKULU TAXI RANK. PICKING AND DROPPING OF PASSENGERS ALONG THE ROUTE. RETURN ROUTE TO IXOPO USING THE S	12.12	22069U2206A010051101 - IXOPO TO RICHMOND		
FROM IXOPO RANK, TURN RIGHT INTO P312 ROAD, TURN TO LEFT P5-2 ROAD (R 56) CROSSING UMKOMAAS RIVER BRIDGE; PASS RICHMOND, THORNVILLE INTO DURBAN ROAD, INTO N3, PASS TOLLGATE, INTO OLD DUTCH ROAD, LEFT INTO MARKET STREET, PASS BEREA RAILWAY STAT LEFT INTO WEST STREET, LEFT INTO BROOK STREET RANK 68B. OFFLOAD LOAD AND RETURN ALONG FORWARD ROUTE IN REVERSE. 12.14 22069U3202D410051093 - IXOPO TO UMZIMKULU FROM IXOPO TAXI RANK TURN THE LEFT INTO P312 ROAD AFTER 2KM TURN INTO P408 ROAD AND TURN RIGHT INTO P5-1 ROAD AND PROCEED TUN LEFT INTO UMZIMKULU TAXI RANK. PICKING AND DROPPING OF PASSENGERS ALONG THE ROUTE. RETURN ROUTE TO IXOPO USING THE S		PROCEED TO SHEPTONE STREET AND NELSON STREET TAXI RANKS. NO PI		
THORNVILLE INTO DURBAN ROAD, INTO N3, PASS TOLLGATE, INTO OLD DUTCH ROAD, LEFT INTO MARKET STREET, PASS BEREA RAILWAY STAT LEFT INTO WEST STREET, LEFT INTO BROOK STREET RANK 68B. OFFLOAD LOAD AND RETURN ALONG FORWARD ROUTE IN REVERSE. 12.14 22069U3202D410051093 - IXOPO TO UMZIMKULU FROM IXOPO TAXI RANK TURN THE LEFT INTO P312 ROAD AFTER 2KM TURN INTO P408 ROAD AND TURN RIGHT INTO P5–1 ROAD AND PROCEED TUN LEFT INTO UMZIMKULU TAXI RANK. PICKING AND DROPPING OF PASSENGERS ALONG THE ROUTE. RETURN ROUTE TO IXOPO USING THE S	12.13	22069U2206LS10051133 - IXOPO TAXI RANK TO DURBAN.		
FROM IXOPO TAXI RANK TURN THE LEFT INTO P312 ROAD AFTER 2KM TURN INTO P408 ROAD AND TURN RIGHT INTO P5–1 ROAD AND PROCEED TUN LEFT INTO UMZIMKULU TAXI RANK. PICKING AND DROPPING OF PASSENGERS ALONG THE ROUTE. RETURN ROUTE TO IXOPO USING THE S		THORNVILLE INTO DURBAN ROAD, INTO N3, PASS TOLLGATE, INTO OLD DU	TCH RO	AD, LEFT INTO MARKET STREET, PASS BEREA RAILWAY STATION,
TUN LEFT INTO UMZIMKULU TAXI RANK. PICKING AND DROPPING OF PASSENGERS ALONG THE ROUTE. RETURN ROUTE TO IXOPO USING THE S	12.14	, , , , , , , , , , , , , , , , , , ,		
INCOME				



LGKZNG33-2022-NOV

REGION: ALL

Application Number: APP0146918

3) Applicant: ZM GAMA ID NO. 6710250484084

Association: MADADENI TAXI OWNERS ASSOCIATION

Existing Licence Holder: NOT APPLICABLE 5)

ID NO. NOT APPLICABLE

Type of application: NEW OPERATING LICENCE 7)

Vehicle Type: MINIBUS 9)

11)

12.1

12.2

Region: AMAJUBA

Gazette Number: LGKZNG33-2022-NOV 2)

4) Applicant Address: **INGOAYIZIVELE**

Existing Licence Holder Address: NOT APPLICABLE 6)

8) Operating Licence Number: LGKZN0103000103 1 X 15 (SEATED) + 0 (STANDING) 10)

2202BR2202BR00047653 · KWAHOFINA ECANAN SECTION TO MADADENI TOWNSHIP
FROM KWAHOFINA CANAN SECTION NEW SETTLEMENT HOUSING AND THE RIVERSIDE PROCEED STRAIGHT ON ROAD BETWEEN SECTION 3 AND
RIVERSIDE HOUSING AT FOUR WAY STOP PROCEED STRAIGHT VIA METHODIST CHURCH VIA SECTION 1 CLINIC AND TAXI RANK, TURN RIGHT AT
SECTION 1 RANK PROCEED STRAIGHT TURN LEFT AT KWAMAVUSO CORNER HOUSE PROCEED STRAIGHT TURN LEFT AT LUTHERAN CHURCH
PROCEED STRAIGHT TURN RIGHT AT EMBONGOLWENI CHURCH, VIA BP GARAGE VIA AMAJUBA DISTRICT OFFICE IKHWEZI SECTION AND VIA SAPS
STATION MADADENI AT ROBOT TURN RIGHT TO INGAGANE INTERSECTION, TURN RIGHT AT THE ROBOT CROSSING INGAGANE RIVER VIA MATUKUSA
NEW TOWNSHIP AT KEYWAY MOTORS (MASTUKUSA) ROBOT PROCEED STRAIGHT VIA RAILWAY STATION KARBOCHEM, TURN LEFT ENTER RECAD N11
AND TURN RIGHT INTO ALLEN STREET TO NEWCASTLE, VIA ARBOR PARK TOWN HOUSES, PROCEED ON ALLEN STREET ENTER NEWCASTLE, TURN
LEFT AT KIRKLAND STREET, TURN RIGHT AT VOORTREKKER STREET PROCEED STRAIGHT ACROSS TERMINUS STREET TAXI RANK RETURN WITH
SAME ROUTE TO MADADENI TOWNSHIP. TURN RIGHT AT KEYWAY MOTORS ROBOT INTO ALBERT WESSWLS ROAD VIA EMABHODINI (NEWCASLE
TEXTILE INDUSTRIES AND HEAVY ENGINEERING INDUSTRY), PROCEED STRAIGHT ENGEN GARAGE VIA FOUR WAY STOP PROCEED STRAIGHT, TURN
RIGHT AT ROBOT VIA KARDBRO TESTING STATION, TURN RIGHT ENTER HARDWICK STREET, TURN LEFT AT KINGS HOTEL INTO HARDING STREET
PROCEED STRAIGHT, TURN RIGHT AT BP GARAGE AND BRADROWS FURTHERS, INTO ALLEN STREET PROCEED STRAIGHT, TURN LEFT AT KIRKLANDS
STREET, TURN RIGHT INTO VOORTRKKER STREET PROCEED STRAIGHT ACROSS TERMINUS STREET PROCEED STRAIGHT, TURN LEFT AT KIRKLANDS
STREET, TURN RIGHT INTO VOORTRKKER STREET PROCEED STRAIGHT ACROSS TERMINUS STREET ENTER NEWCASTLE APPROVED TAXI RANK
RETURN WITH SAME ROUTE TO MADADENI (WABESTER) TO NEWCASTLE

RETURN WITH SAME ROUTE TO MADADENI (KWABESTER) TO NEWCASTLE

1202BR2202BR020057614 - MADADENI (KWABESTER) TO NEWCASTLE

15 FROM KWABESTER (TURN OFF TO ISCOR), VIA HOSTEL, VIA EGESINI, RIGHT AT ROAD INTERSECTION, RIGHT AT ZENZELE T-JUNCTION (BETWEEN 4

15 AND 5), VIA WALL TO WALL SHOP, VIA SURGERY, VIA EZINCWADINI, VIA MAZIBUYE TESTING STATION, LEFT OF RIGHT VIA AMAJUBA COLLEGE, VIA

16 MAGISTRATES OFFICE, VIA POLICE STATION, TURN RIGHT AT INGAGANE INTERSECTION AND ROBOT. AT KEYWAY MOORS PROCEED STRAIGHT VIA

17 MARIONY STATION, VIA KARBOCHEM, TURN LEFT OF ENTER N11 ROAD, TURN RIGHT AT ALLEN STREET; VIA ARBOR PARK, POLICE

17 STATION/NEWCASTLE HIGH SCHOOL, TURN LEFT AT KIRKLAND STREET, TURN RIGHT AT VOORTREKKER STREET PROCEED ACROSS TERMINUS

18 STREET ENTER APPROVED NEWCASTLE TAXI RANK. RETURN WITH SAME ROUTE TO MADADENI TOWNSHIP OR FROM BESTER STOP T-DISJUNCTION

18 (ISCOR PTY LTD), TURN OFF. TURN LEFT AT EMATSHENI AMHLOPHE PROCEED STRAIGHT VIA OLD KZT DEPOT, VIA WORLD OF PRAISE CHURCH,

17 TURN RIGHT AT T-JUNCTION, TURN LEFT AT ROBOT BEER WHOLESALE, ENTER ROAD BETWEEN SECTION 2 EAST AND SECTION 5 WEST, TURN

18 RIGHT PROCEED ON ROAD, VIA SECTION 5, AMAJUBA COLLEGE, MAGISTRATES OFFICE AND POLICE STATION PROCEED TO INGAGANE T-JUNCTION,

17 TURN RIGHT TO INGAGANE INTERSECTION. AT KEWWAY MOTORS (MATUKUSA) ROBOT PROCEED STRAIGHT VIA RAILWAY STATION KARBOCHEM,

18 TURN LEFT ENTER ROAD 11 AND TURN RIGHT INTO ALLEN STREET TO NEWCASTLE. VIA ARBOR PARK TOWN HOUSES, PROCEED ON ALLEN STREET

18 ENTER NEWCASTLE, TURN LEFT AT KIRKLAND STREET, TURN RIGHT AT VOORTREKKER STREET PROCEED ACROSS TERMINUS STREET ENTER

18 APPROVED NEWCASTLE TAXI RANK. RETURN WITH SAME ROUTE TO MADADENI (KWANYEMBE) TO NEWCASTLE.

12.3

2202BR2100F500057617 - MADADENI (KWANYEMBE) TO NEWCASTLE
FROM N SECTION TAXI RANK KWANYEMBE, TURN RIGHT ENTER P SECTION ENTER ROAD FROM P1 STOP, VIA POST BOX, TURN LEFT AT STAFFORD
CLINIC OR RIGHT. TURN RIGHT ENTER M SECTION. TURN RIGHT AT ROAD INTERSECTION VIA DEDANGIFUNDE HIGH SCHOOL, TURN LEFT
MUZIKAYISE JUNIOR PRIMARY, TURN RIGHT ENTER L SECTION STRAIGHT TURN LEFT ON ROAD BETWEEN SECTION 7 AND SECTION 6 TO MADADENI
BREWERY VIA VIRGINIA SUPERMARKET, VIA MADADENI LIGHT INDUSTRIES, VIA BINDA HARDWARE MOYOMUHLE TAXI RANK AND COMMUNITY
CENTRE. AT ROBOT TURN RIGHT ENTER MAIN ROAD P483 FROM NEWCASTLE TO OSIZWENI, BUFFALO FLATS AND UTRECHT TO NEWCASTLE AT
INGAGANE ROBOT CROSS-OVER INGAGANE RIVER TURN LEFT AT KEYWAY MOTORS ROBOT INTO ASIPHEPHE ROAD ENTER ALBERT WESSELS
ROAD. VIA LIGHT AND TEXTILE INDUSTRIES EMABHODINI TO NEWCASTLE VIA PROTECTION SERVICE TURN RIGHT ALLEN STREET PROCEED TURN
LEFT AT KIRKLAND STREET, TURN RIGHT AT VOORTREKKER STREET PROCEED ACROSS TERMINUS STREET, ENTER APPROVED NEWCASTLE TAXI
RANK. RETURN WITH SAME ROUTE TO MADADAENI TOWNSHIP.

12.4 2202BR2100F500057618 - MADADENI TO NEWCASTLE

22028H2TUUFSUUDSTATS - MADADENT TO NEWCASTLE. FROM PETWEEN R-SECTION AND SECTION 6, TURN LEFT RASTA PAZZA SHOP, STRAIGHT, FROM R-SECTION TAXI RANK R826 HOUSE RIGHT, ENTER ROAD BETWEEN R-SECTION AND SECTION 6, TURN LEFT RASTA PAZZA SHOP, STRAIGHT, VIA ZENZELE SHOPPING COMPLEX, VIA MADADENI HOSPITAL, TURN RIGHT AT INTERSECTION, VIA CRIPPLE CENTRE AND VIA CIRCUIT OFFICE, VIA AMAJUBA TECHNOLOGY CENTRE, TURN LEFT ENTER SECTION 2, VIA MADUBA COLLEGE, VIA MAGISTRATES OFFICES AND MADADENI POLICE SERVICE, TURN LEFT AT INGAGANE INTERSECTION ROBOT ROAD 483, VIA MATUKUSA NEW SETTLEMENT, AT AMATUKUSA ROBOT, TURN RIGHT INTO ASIPHEPHE ROAD, PROCEED STRAIGHT ENTER ALBERT WESSELS ROAD, VIA EMABHODINI TEXTILE AND LIGHT INDUSTRIES ALTERNATIVE ROUTE

ALTERNATIVE ROUTE
FROM EGESINI SECTION 7 R VIA KHULAKAHLE CRÈCHE, VIA MCEBOWOLWAZI PRIMARY SCHOOL, TURN RIGHT AT MCEBOWOLWAZI PRIMARY
SCHOOL, TURN LEFT AT L POST OFFICE BOX, TURN LEFT AT HOUSE L597, TURN RIGHT AT MAZULU HIGH SCHOOL, TURN LEFT AT ZENZELE
SUPERMARKET, VIA MADADENI HOSPITAL, TURN RIGHT AT ROAD INTERSECTION, VIA CRIPPLE CENTRE, VIA EDUCATION CIRCUIT OFFICE, VIA
AMAJUBA TECHNOLOGY, TURN LEFT, ENTER SECTION 2 ROAD, VIA AMAJUBA COLLEGE, VIA MAGISTRATES OFFICE AND SAPS STATION, PROCEED
STRAIGHT, VIA IKHWEZI STATION, TURN RIGHT AT ASIPHEPHE ROAD, ENTER ALBERT WESSELS ROAD, VIA AMABHODINI PROCEED STRAIGHT, VIA
PROTECTION SERVICES, TURN RIGHT, ENTER ALLEN STREET, PROCEED STRAIGHT, TURN LEFT AT KIRKLAND STREET, TURN RIGHT AT
VOORTREKKER STREET, PROCEED ACROSS TERMINAL STREET, ENTER NEWCASTLE APPROVED TAXI RANK AND RETURN WITH SAME ROUTE TO
MADADADENI SECTION

12.5

MADADENI SECTION.

2202BR2100F500057619 - MADADENI (LISTER FARM) TO NEWCASTLE
LISTER FARM/SIZANANI SCHOOL GRAVEL ROAD, VIA SIZAMOKUHLE PRIMARY, VIA FAMILY PACK STORE, TURN RIGHT STRAIGHT, ACROSS THE
THEKU RIVER/BUTHELEZI SHOP 1087, VIA HLONIPHANI REST ON THE RIGHT, ENTER P 1 SECTION (MTN ARIAL) BUHLEBOMSHADO SHOP, TURN LEFT
AT MKHULUKHULU STORE, TURN RIGHT AT KUSAKUSA/SOMETHING XM SECTION, VIA EYAKHO COMPLEX GO STRAIGHT VIA EKUPHAKAMENI STORE,
TURN LEFT AT LOKOTHWAYO BRICK BLOCKS, TURN RIGHT AT EKHAMDUZE LIQUOR STORE L SECTION, VIA MADADDA BUTCHERY AND CAFÉ
ENTERPRISE, TURN RIGHT AT MADADENI BREWERY VIA VIRGINIA SUPERMARKET, VIA MADADENI LIGHT TEXTILE INDUSTRIES, VIA BINDA BUILDING
MATERIAL SUPPLY STORE, STRAIGHT MOYOMUHLE TAXI RANK VIA COMMUNITY CENTRE. AT ROBOT TURN RIGHT ENTER MAIN ROAD FROM
NEWCASTLE TO OSIZWENI UTRECHT- STRAIGHT ACROSS INGAGANE RIVER ROBOT TO THE NEXT ROBOT VIA KEYWAY MOTORS, RETURN RIGHT TO
ALBERT WESSELS DRIVE OR STRAIGHT, VIA RAILWAY STATION KARBOCHEM OFF-RAMP, TURN LEFT ENTER N11 ABOUT 1 KILOMETER DRIVE TURN
RIGHT INTO ALLEN STREET, VIA ARBOR PARK STRAIGHT INTO TOWN (ALLEN STREET) TURN LEFT AT KIRKLAND STREET, TURN RIGHT AND DRIVE
ACROSS STREET ENTER APPROVED NEWCASTLE TAXI RANK.

12.6

2100F52207J510057625 - NEWCASTLE (MADADENI 6) TO VRYHEID FROM NEWCASTLE TAXI RANK AND FROM MADADENI SECTION 6 TO VRYHEID FROM NEWCASTLE TAXI RANK IN NEWCASTLE PROCEED STRAIGHT ACROSS TERMINUS STREET, INTO VOORTREKKER STREET, TURN LEFT AT KIRKLAND STREET, TURN RIGHT AT ALLAN STREET (MAIN STREET)
PROCEED STRAIGHT VIA ARBOR PARK SUBURBS, TURN LEFT ENTER N11 ROAD PROCEED STRAIGHT, TURN RIGHT INTO P483 PROCEED STRAIGHT
TURN LEFT AT CAVERN ROBOT TO (PICK UP POINT) SECTION 6 RETURN THE SAME ROAD TO CAVERN ROBOT, TURN LEFT AT ROBOT, ENTER P483
ROAD, VIA OSIZWENI TO UTRECHT, TURN RIGHT AT UTRECHT ROAD INTERSECTION ENTER R34 ROAD PROCEED.



LGKZNG33-2022-NOV

12.7	2100F52202EN10057626 - NEWCASTLE TO ESTCOURT FROM NEWCASTLE APPROVED TAXI RANK, TURN RIGHT AT VOORTREKKER, TURN LEFT TO KIRKLAND STREET, TURN RIGHT ENTER ALLEN STREET, TURN RIGHT TO N11, TURN LEFT TO HELPMEKKAR, TURN TO PETERS ROAD, TURN RIGHT TO COLENSE ROAD, TURN LEFT TO R103, ENTER ALEXANDRA ROAD, TURN RIGHT TO HARDING STREET ENTER APPROVED ESTCOURT TAXI RANK. RETURN WITH THE SAME ROUTE TO NEWCASTLE.
12.8	2100F52100BF10057627 - NEWCASTLE TO LADYSMITH. FROM NEWCASTLE APPROVED TAXI RANK PROCEED ACROSS TERMINUS STREET ENTER VOORTREKKER STREET TURN LEFT AT KIRKLAND STREET, TURN RIGHT ENTER ALLEN STREET, TURN RIGHT TO N11 JOIN CRAWCHAW STREET, TURN LEFT ENTER LADYSMITH APPROVED TAXI RANK RETURN WITH THE SAME ROUTE TO NEWCASTLE.
12.9	2100F522068T10057628 - NEWCASTLE TO PITERMARITZBURG. FROM NEWCASTLE APPROVED TAXI RANK PROCEED ACROSS TERMINUS STREET, ENTER VOORTREKKER STREET, TURN LEFT TO KIRKLAND STREET, TURN RIGHT ENTER ALLEN STREET, TURN LEFT TO N11, TURN LEFT TO HELPMEKKAR ROAD, TURN RIGHT TO PETERS ROAD THROUGH INDUSTRIAL, TURN RIGHT TO COLENSO ROAD, TURN RIGHT TON3, TURN LEFT TO CHURCH STREET, TURN LEFT TO EAST STREET ENTER PIETERMARITZBURG APPROVED TAXI RANK. RETURN WITH THE SAME ROUTE TO NEWCASTLE.
12.10	2100F52206LS10057629 - NEWCASTLE TO DURBAN FROM NEWCASTLE APPROVED TAXI RANK, PROCEED ACROSS TERMINUS STREET, TURN RIGHT AT VOORTREKKER STREET, TURN LEFT INTO KIRKLAND STREET, TURN RIGHT ENTER ALLEN STREET PROCEED STRAIGHT, TURN RIGHT TO N11, TURN LEFT TO HELPMEKKAR, TURN RIGHT TO PETERS ROAD, TURN RIGHT TO COLENSO ROAD, TURN LEFT TO R103, TURN LEFT TO N3, TURN LEFT TO ALICE STREET, TURN LEFT TO ALBERT ROAD, TURN RIGHT TO MNGENI ROAD ENTER APPROVED DURBAN TAXI RANK CORNER OF UMNGENI ROAD AND OSBORN ROAD. RETURN WITH THE SAME ROUTE TO NEWCASTLE.
12.11	2202BR2202BR00057631 - MADADENI TO ALL SECTIONS FROM MADADENI SHOPRITE SHOPPING CENTRE TO ALL SECTIONS WITHIN MADADENI TOWNSHIP. PICK AND DROP TO AND FROM AND TURN TO MADADENI SHOPRITE SHOPPING CENTRE.
12.12	2202BQ2100F500057632 - NEWCASTLE TAXI RANK TO NEWCASTLE TOWNLANDS FROM TAXI RANK INTO TERMINUS STREET TURN LEFT AT VOORTREKKER STREET TURN LEFT INTO KIRKLAND STREET, TURN LEFT INTO ALLEN STREET, PROCEED STRAIGHT TURN RIGHT AT DRAKENSBURG DRIVE PROCEED STRAIGHT, VIA MONTE VISTA, TURN LEFT INTO AQUAMARINE DRIVE, TURN RIGHT INTO AMETHYST ROAD PROCEED STRAIGHT TURN RIGHT AT DRAKENSBURG DRIVE, TURN LEFT INTO VICTORIA ROAD PROCEED STRAIGHT VIA AMAJUBA LODGE, CHECKERS SHOPPING CENTRE, TURN RIGHT AT ROBOT INTO ALLEN STREET PICK AND DROP TO AND FROM. RETURN WITH SAME ROUTE TO NEWCASTLE TAXI RANK.
12.13	2100F522076I10057639 - NEWCASTLE TO NONGOMA MADADENI TO SECTION 6 IN NEWCASTLE TO NONGOMA. FROM MADADENI SECTION 6 IN NEWCASTLE TO NONGOMA. FROM MADADENI SECTION 6 PROCEED STRAIGHT TO CAVAN FARM ROBOT, TURN LEFT ROAD INTERSECTION ENTER P483 ROAD, VIA OSIZWENI TO UTRECHT, TURN RIGHT AT UTRECHT ROAD INTERSECTION ENTER R34 ROAD PROCEED STRAIGHT VIA NHLAZADELO SCHOOL, TURN LEFT AT BLOOD RIVER ENTER R33 AND R34 TO VRYHEID PROCEED STRAIGHT AT CROSS ROADS BEFORE REACHING VRYHEID ON REACHING R34 ROAD PROCEED STRAIGHT VIA BHEKUZULU TOWNSHIP ENTER R69 ROAD LOUWSBURG, PROCEED STRAIGHT VIA DRIEFONTEIN, VIA CORONATION, TURN RIGHT ENTER R618 ROAD VIA NGOME FOREST, VIA BENEDICT HOSPITAL TO NONGOMA TOWN PROCEED STRAIGHT ENTER NONGOMA TAXI RANK, RETURN SAME ROUTE TO MADADENI SECTION 6 AND NEWCASTLE.
12.14	2100F521005B10057640 - NEWCASTLE TO EMPANGENI. FROM MADADENI SECTION 6 AND NEWCASTLE TAXI RANK. FROM NEWCASTLE TAXI RANK PROCEED ACROSS TERMINUS STREET INTO VOORTREKKER STREET, TURN LEFT AT KIRKLAND STREET, TURN RIGHT AT ALLEN STREET PROCEED STRAIGHT VIA ARBOR PARK SUBURB, TURN LEFT INTO N11 ROAD PROCEED STRAIGHT TURN RIGHT TO P483 ROAD VIA BLAAUBOSCH OSIZWENI TO UTRECHT, TURN RIGHT AT UTRECHT ROAD INTERSECTION ENTER R34 ROAD PROCEED STRAIGHT TURN LEFT AT BLOODRIVER ENTER R33 ROAD AND R34 PROCEED STRAIGHT VIA STILWATER BP GARAGE ON ROAD TO VRYHEID, TURN RIGHT AT CROSS ROADS BEFORE ENTERING VRYHEID PROCEED ON R34 ROAD VIA VRYHEID PROCEED STRAIGHT VIA MELMOTH, TURN LEFT AT ENKWALINI NDUNDULU AREA PROCEED STRAIGHT ON R34 ENTER EMPANGENI MAIN ROAD TURN RIGHT AT BOXER SHOPPING CENTER ENTER ?A? TAXI RANK EMPANGENI, RETURN SAME ROUTE TO MADADENI SECTION 6 NEWCASTLE.
12.15	2100F52202BQ00057662 - NEWCASTLE TO NORMANDEEN
	FROM NEWCASTLE TAXI RANK EXIT WITH TERMINUS STREET TURN LEFT WITH SUTHERLAND STREET TURN RIGHT WITH SCOTT STREET TO LENNOXTON WITH ROAD P39 TO NORMANDIEN PICK AND DROP RETURNING USING SAME ROUTE.
12.16	2100F521004P10057664 - NEWCASTLE TO DUNDEE. FROM NEWCASTLE APPROVED TAXI RANK PROCEED ACROSS TERMINUS STREET, ENTER VOORTREKKER STREET TURN LEFT TO KIRKLAND STREET, TURN RIGHT ENTER ALLEN STREET, PROCEED TURN LEFT TO N11 PROCEED STRAIGHT TURN LEFT TO R621 VIA NDH ENTER PROCEED STRAIGHT VIA HUTTERNSPRUT TURN LEFT TO DUNDEE ENTER LANDMAN STREET TURN LEFT ENTER DUNDEE APPROVED TAXI RANK RETURN WITH SAME ROUTE TO NEWCASTLE.
12.17	2202BR2100F500057612 - MADADENI (LIBRARY) TO NEWCASTLE FROM MADADENI LIBRARY AND COMMUNITY HALL, TURN LEFT INTO BEER WHOLESALE, TURN RIGHT AT ROBOT, AND PROCEED TO AMAJUBA COLLEGE, MAGISTRATE OFFICE. OR FROM MADADENI LIBRARY, TURN RIGHT TO ROAD INTERSECTION BETWEEN SECTION 2 AND 3, TURN LEFT TO KWASBALI TAVERN (BETWEEN 2 AND 3), TURN LEFT METHODIST CHURCH, PROCEED TO SECTION 1 CLINIC, KHUZANI SHOPPING CENTRE, PROCEED STRAIGHT TO BP GARAGE, AMAJUBA DISTRICT MUNICIPALITY OFFICE, IKHWEZI SECTION/POLICE STATION, TURN RIGHT AT ROBOT, TURN RIGHT TO INGABAR ROAD INTERSECTION. TURN RIGHT AT THE ROBOT CROSSING INGAGANE RIVER TO MATUKUSA NEW TOWNSHIP AT KEYWAY MOTORS (MATUKUSA) ROBOT PROCEED STRAIGHT TO RAILWAY STATION KARBOCHEM. TURN LEFT ENTER ROAD N11 AND RIGHT INTO ALLEN STREET TO NEWCASTLE INTO ARBOR PARK TOWN HOUSES, PROCEED ON ALLEN STREET ENTER NEWCASTLE. TURN LEFT AT KIRKLAND STREET, TURN RIGHT AT VOORTREKKER STREET PROCEED ACROSS TERMINUS STREET ENTER APPROVED NEWCASTLE TAXI RANK. RETURN WITH THE SAME ROUTE TO MADADENI TOWNSHIP
12.18	2202BR2100F500057613 - MADADENI (HIGH SCHOOL) TO NEWCASTLE FROM MADADENI HIGH SCHOOL, TURN RIGHT AT EMATSHENI AMHLOPHE TO ENYOKENI SECTION 3, TURN LEFT VODACOM CONTAINERS TO BHEKUKUPHIWA RESTAURANT, LEFT AT EHASHINI STOP TO ST JOHN CHURCH, TURN RIGHT TOWARDS SHOPRITE CENTRE, RIGHT AT CLINIC NO.7, TO KWASBALI TAVERN, TURN LEFT AT METHODIST CHURCH, TO CLINIC NO.1 AT SECTION 1 TO SECTION1, TURN LEFT AT BP GARAGE, TO AMAJUBA MUNICIPALITY OFFICE, INTO IKHWEZI SECTION, TO MADADENI POLICE STATION, TURN RIGHT AT ROBOT, RIGHT AT INGAGANE INTERSECTION ROBOT, ENTER ROAD 0483 FROM UTRECHT, OSIZWENI TO NEWCASTLE, TURN RIGHT AT KEYWAY MOTORS TO EMABHODI, PROTECTION SERVICE TURN ENTER RIGHT ALLEN STREET AT KEYWAY MOTORS PROCEED STRAIGHT, INTO RAILWAY STATION, KARBOCHEM OFF-RAMP TURN LEFT ENTER N11, TURN RIGHT AT ALLEN STREET TO NEWCASTLE, PROCEED ON ALLEN STREET, TURN LEFT AT KIRKLAND STREET, TURN RIGHT AT VOORTREKKER STREET, PROCEED ACROSS TERMINUS STREET ENTER APPROVED NEWCASTLE TAXI RANK. RETURN WITH SAME ROUTE TO MADADENI TOWNSHIP
	ALTERNATE: ROUTE STARTING POINT SAME AS ABOVE BUT AT KEYWAY MOTORS PROCEED STRAIGHT, TO RAILWAY STATION, TO KARBOCHEM OFF-RAMP, TURN LEFT ENTER N11, TURN RIGHT AT ALLEN STREET TO NEWCASTLE, PROCEED STRAIGHT INTO ARBOR PARK SUBURBS PROCEED ALONG TERMINUS STREET ENTER NEWCASTLE APPROVED TAXI RANK. RETURN SAME ROUTE TO MADADENI TOWNSHIP.



LGKZNG33-2022-NOV

REGION: ALL

12.19

2202BR2100F500057615 - MADADENI TO NEWCASTLE (TEXTILE INDUSTRY)
FROM ZENZELE SHOPPING CENTRE, TURN RIGHT AT MADADENI HOSPITAL, TURN LEFT AT THOKOZA SHOPPING CENTRE, TURN RIGHT AT SCHOOL
FOR DEAF, TURN LEFT CLINIC NO.5, SECTION5, VIA NTOBEKO L. P. SCHOOL, TURN LEFT OR RIGHT AMAJUBA COLLEGE, VIA MAGISTRATE OFFICE, VIA
POLICE STATION, TURN RIGHT TO INGAGANE INTERSECTION, TURN RIGHT AT THE ROBOT CROSSING INGAGANE RIVER, VIA MATUKUSA) ROBOT TURN RIGHT AT INTERSECTION BETWEEN 5 AND 2 TOWARDS BEER WHOLESALE, TURN LEFT
AT ROBOT, PROCEED. TURN LEFT AT CLINIC 3 SECTION 3 VIA KWASIBALI TAVERN, TURN LEFT AT METHODIST, VIA SECTION, I, VIA AMAJUBA DISTRICT
OFFICE, VIA KHUZANI SHOPPING CENTER, LEFT AT BP GARAGE, VIA MAGISTRATE VIA AMAJUBA DISTRICT, VIA IKHWEZI SECTION, TURN RIGHT AT
MADADENI POLICE STATION ROBOT, PROCEED STRAIGHT TURN RIGHT INTO P483 ROAD TO MATUKUSA NEW SETTLEMENT (PICK AND DROP)
PROCEED STRAIGHT, TURN AT KEWAY MOTORS INTO ASIPHEPHE ROAD PROCEED STRAIGHT ENTER ALBERT WESSELS DRIVE TO NEWCASTLE
TEXTILE INDUSTRIES OFFLOAD AND LOAD ALL AROUND TEXTILE INDUSTRIES OR RETURN WITH SAME ROUTE TO MADADENI APPROVED TAXI RANK.
PROCEED TURN LEFT AT CLINIC 3 SECTION 3 VIA KWASBALI TAVERN, LEFT AT METHODIST, VIA SECTION 1, VIA AMAJUBA DISTRICT OFFICE, VIA
KHUZANI SHOPPING CENTER, LEFT AT BP GARAGE VIA MAGISTRATES OFFICE VIA AMAJUBA DISTRICT VIA IKHWEZI SECTION, RIGHT AT MADADENI
POLICE STATION ROBOT, PROCEED TO NEWCASTLE OR RETURN WITH SAME ROUTE TO APPROVED CHECKERS TAXI RANK.

2202BR2100F500057616 - MADADENI (KWAMSIMANGO) TO NEWCASTLE 12.20

2202BR2100F500057616 - MADADENI (KWAMSIMANGO) TO NEWCASTLE FROM BREWERY (SORGHUM BEER) TOWN MILES TAVERN (KWAMSIMANGO), TURN LEFT AT BREWERY, VIA ITHALA INDUSTRIAL SITE AT SECTION 6, FROM BREWERY (SORGHUM BEER) TOWN MILES TAVERN (KWAMSIMANGO), TURN LEFT AT BREWERY, VIA ITHALA INDUSTRIAL SITE AT SECTION 6, PROCEED STRAIGHT, TURN LEFT ZENZELE SHOPPING CENTER AT SECTION 5, PROCEED BETWEEN SECTIONS AND MADADENI HOSPITAL. TURN RIGHT AT ROAD INTERSECTION SHORT HOMES. VIA CRIPPLE CENTER VIA EDUCATION (OFFICE IGCUIT OFFICE) ROAD BETWEEN SECTION 5 OPENING VELD, VIA AMAJUBA TECHNOLOGY CENTRE, LEFT ENTER ROAD FROM OLD KZT DEPOT, BEER WHOLESALER, VIA AMAJUBA COLLEGE, VIA MAGISTRATE OFFICE PROCEED STRAIGHT TO INGAGANE RIVER, VIA MATUKUSA NEW TOWNSHIP. AT KEWAY MOTORS (MATUKUSA) ROBOT PROCEED STRAIGHT VIA RAILWAY STATION, KARBOCHEM, TURN LEFT ENTER ROAD N11 AND ERTURN RIGHT INTO ALLEN STREET TO NEWCASTLE, VIA ARBOR PARK TOWN HOUSES, PROCEED ON ALLEN STREET ENTER NEWCASTLE, TURN LEFT AT KIRKLAND STREET, TURN RIGHT AT VOORTREKKER STREET, PROCEED ACROSS TERMINUS ENTER APPROVED NEWCASTLE, TURN LEFT AT KIRKLAND STREET, TURN RIGHT AT VOORTREKKER STREET, PROCEED ACROSS TERMINUS ENTER APPROVED NEWCASTLE. TAXI RANK. RETURN WITH SAME ROUTE TO MADADENI TOWNSHIP.

12.21 2202BR2202BR00057620 - MADADENI (JOBSTOWN / EMASONDEZA) TO MADADENI

FROM KWADANISA STOP JOBSTOWN, TURN RIGHT ON ROAD D1335, VIA ZUKA TRUST FARM, TURN LEFT JOBSTOWN SCHOOL AND ISIKHALISEZWE S. PRIMARY SCHOOL, PROCEED ACROSS THEKU RIVIA MASKRAAL PROCEED STRAIGHT, ENTER SECTION MADADENI, TURN RIGHT AT ISCOR HOSTEL, VIA ISCOR HOSTEL (INGQAYI HOSTEL) PROCEED STRAIGHT TURN LEFT AT EMATSHENI AMHLOPHE, TURN RIGHT AT CORNER HOUSE KWAMDLALOSE PROCEED STRAIGHT TURN LEFT SHOPRITE CHECKERS ENTER CHECKERS APPROVED TAXI RANK OFF-LOAD AND RETURN WITH SAME ROUTE TO MASONDEZA. ALTERNAIVE ROUTE FROM KWAMDLALOSE CORNER HOUSE PROCEED STRAIGHT VIA CHECKERS SHOPPING CENTER, VIA SECTION 3
CLINIC, TURN RIGHT AT ROAD INTERSECTION PROCEED STRAIGHT VIA KWASIBALI TURN LEFT AT METHODIST CHURCH PROCEED STRAIGHT VIA
SECTION 1 TAXI RANK VIA EKHUZANI, VIA EMBONGOLWENI, VIA BP GARAGE, VIA IKHWEZI SECTION, VIA MADADENI POLICE STATION AT THE ROBOT TURN LEFT PROCEED STRAIGHT ENTER MAGISTRATE AND WELFARE OFFICE PARKING AND LOAD / OFFLOAD. RETURN THE SAME ROUTE TO

12.22 2202BR2202BR00057621 - MADADENI TO MADADENI (SIBHASHA KILBARCHAN)

FROM NEWCASTLE TAXI RANK, TURN LEFT INTO TERMINUS STREET, TURN RIGHT AT VOORTREKKER STREET, TURN LEFT AT KIRKLAND STREET, AND TURN RIGHT AT ALLEN STREET.

FROM NEWCASTLE TAXI RANK, TURN RIGHT AT TERMINUS STREET, TURN LEFT AT SUTHERLAND STREET, TURN LEFT AT HOSPITAL VIA PROVINCIAL HOSPITAL NEWCASTLE PRISON TURN RIGHT INTO ALLEN STREET, PROCEED TURN RIGHT INTON11 LADYSMITH ROAD, TURN RIGHT TO INDIAN VILLAGE RETURN SAME ROUTE ACROSS N11, LEFT INTO KILBARCHEN VILLAGE, TURN LEFT AT 4TH AVENUE RETURN SAME ROUTE TURN LEFT INTO INGAGANE ROAD, TURN LEFT TO KILBARCHEN GOLF CLUB RETURN SAME ROUTE TURN LEFT, AT BUTHELEZI STREET VIA OLD POWERSTATION. PROCEED STRAIGHT INTO INGAGANE TOWNSHIP TURN LEFT INTO INGAGANE CLUB INTO 3RD AVENUE AT INGAGANE TOWNSHIP OFFICE RETURN WITH SAME BOUTE TO MADADENI

ALTERNATIVE.

ROUTE FROM NEWCASTLE TAXI RANK PROCEED ACROSS TERMINUS STREET, TURN LEFT AT VOORTREKKER STREET, TURN RIGHT AT KIRKLAND STREET, PROCEED STRAIGHT TURN LEFT AT SUTHERLAND STREET VIA PICK N PAY SHOPPING CENTER VIA TECHNIKON SA. TURN LEFT AT HOSPITAL STREET PROCEED STRAIGHT TURN RIGHT ALLEN STREET VIA ARBOD PARK SUBURB, TURN LEFT ENTER N11 TURN RIGHT INTO P483 ROAD TO MADADENI, OSIZWENI AND UTRECHT, TURN RIGHT KARBOCHEM VIA KARBOCHEM PROCEED STRAIGHT VIA ROY POINT CEMETERY, PROCEED STRAIGHT ENTER VEZIBUHLE SETTEMENT (KNOWN AS EMPONGPONGWENI) RETURN WITH THE SAME ROUTE TO NEWCASTLE APPROVED TAXI RANK. ALTERNATIVE TO ROUTE 11TURN RIGHT TO BALLANGEIGCH AND RETURN AND TURN LEFT TO VEZIBUHLE

2202BR2202BS00057622 - MADADENI TO OSIZWENI

2202BR2202BS00057622 - MADADENI TO OSIZWENI
FROM MADADENI TO OSIZWENI TOWNSHIP FROM MAGISTRATE OFFICE, MADADENI TOWNSHIP, TURN LEFT ENTER ROAD BETWEEN SECTION 2 AND
MUNICIPALITY OFFICES. TURN RIGHT AT BP GARAGE PROCEED STRAIGHT VIA IMBONGOLWENI CHURCH, VIA KHUZANI SHOPPING CENTRE VIA
METHODIST CHURCH. SECTIONS 1 PROCEED STRAIGHT AT FOUR WAY STOP ON ROAD BETWEEN RIVERSIDE HOUSES AND SECTION 3 TURN RIGHT
AT KWAMABOYA. VIA EHASHINI STOP. VIA ST HOHN CHURCH, TURN RIGHT AT CHECKERS SHOPPING CENTER VIA CLINIC, SECTION 3, TURN LEFT AT
CLINIC, AND PROCEED VIA MADADENI LIBRARY, VIA BEER WHOLESALE DEPORT, VIA MAZIBUYE TESTING STATION. PROCEED STRAIGHT, AT
ZENZELE SHOPPING CENTER, TURN RIGHT AND TURN LEFT VIA MADADENI HOSPITAL ROAD BETWEEN SECTION 6 AND MADADENI HOSPITAL, TURN
LEFT AT AMAZULU HIGH SCHOOL, TURN RIGHT AT ROAD INTERSECTION (ROAD BETWEEN SECTION 6 AND SECTIONY), VIA MADODA SHOPPING
ENTERPRISE, TURN RIGHT AT MADADENI BREWERY VIA MOYOMUHLE TAXI RANK, TURN LEFT AT THE ROBOT ENTER ROAD TO OSIZWENI AND
UTRECHT VIA NINE MILE STOP, VIA BLAAUBOSCH AREA, TURN RIGHT AT EMPANGENI, TURN LEFT ENTER OSIZWENI TOWNSHIP (SOUTH), PROCEED
STRAIGHT VIA QHUBIMFUNDO S. P. SCHOOL AND VIA XOLANI HIGH SCHOOL. TURN RIGHT AT ROAD INTERSECTION VIA OSIZWENI BUSINESS ARE, VIA
POST OFFICE (OSIZWENI) AND S.A.P.S. STATION, TURN LEFT PROCEED STRAIGHT, TURN RIGHT AT ROAD INTERSECTION VIA OSIZWENI BUSINESS ARE, VIA
POST OFFICE (OSIZWENI) AND S.A.P.S. STATION, TURN LEFT PROCEED STRAIGHT TO TOP TANK, TURN LEFT KWAMBHOKO (SAND SUPPLY DEPORT)
VIA LONG HOMES HOUSING, TURN RIGHT AT MATSHEKETSHENI SECTION, VIA KWA BOB SHOPPING CENTRE, AND MASKOPHASINI, TURN LEFT AT
DEPOT. ON THE THIRD ROAD FROM KHUZANI SHOPPING CENTRE, TURN RIGHT AT KWA
WILAKAZI CORNER HOUSE, VIA 5 STAR CENTRE AND FIRE STATION OSIZWENI, AND TURN RIGHT AT T.V. LIQUOR STORE. PROCEED STRAIGHT VIA
KAKALASPAN AREA (RURAL AREA) VIA MILLENNIUM CASH STORE. EMPOMPINI RETURN SAME ROUTE TO MADADENI TOWNSHIP.

12.24 2100F52202BQ00057623 - NEWCASTLE TO NEWCASTLE (IMPONDO/BAHLOKAZI)

FROM NEWCASTLE APPROVED TAXI RANK, TURN RIGHT AT TERMINUS STREET, TURN LEFT AT GURTHERLAND STREET, TURN RIGHT AT SCOTTS STREET, VIA PICK N PAY SHOPPING CENTRE, PROCEED STRAIGHT VIA CAPRICORNA HOTEL, ENTER BOUNDARY STREET AT LENOXTON TOWNSHIP, PROCEED VIA CALTEX GARAGE (PETROL), VIA RICHVIEW CIVIC HALL, VIA BABS SCRAP YARD, VIA NCANDU COMBINED SCHOOL, TURN LEFT AT CHEMSFORD ROAD, VIA FARMERS ASSOCIATION AUCTION SALE, TURN RIGHT ITO ROAD D502 TO EKUSENI YOUTH DEVELOPMENT CENTRE, ENTER CHEMPSFORD ROAD, PROCEED STRAIGHT. AT CHEMPSFORD DAM, TURN RIGHT INTO ROAD R621 TO BAHLOKAZI HIGH SCHOOL RETURN WITH THE SAME ROAD R621 FROM HAIGH SCHOOL VIA CHEMSFORD WATER WORKS. RETURN WITH THE SAME ROUTE FROM GIJIMA SCHOOL R621, TURN RIGHT AT CHELMSFORD DAM. RETURN WITH THE SAME ROUTE APPROVED TAXI RANK.



LGKZNG33-2022-NOV

REGION: ALL

2202BR2100F500057624 - MADADENI TO NEWCASTLE

FROM P1 SECTION 7(P) PROCEED STRAIGHT TO KWAMAKHULUKHULU SUPERMARKET. TURN LEFT AT THE CORNER PROCEED STRAIGHT. TURN FROM P1 SECTION 7(P) PROCEED STRAIGHT TO KWAMAKHULUKHULU SUPERMARKET, TURN LEFT AT THE CORNER PROCEED STRAIGHT, TURN RIGHT ENGULUBENI OR KUSAKUSA ENTER M-SECTION 7, VIA EYAKHO SHOPPING COMPLEX PROCEED STRAIGHT VIA EKHAMDUZE STORE, TURN LEFT AT LOKOTHWAYO BRICK & TILE SUPPLY, TURN RIGHT AT EKHAMDUZELIQUOR STORE ENTER L SECTION PROCEED, STRAIGHT TURN RIGHT, AT INTERSECTION, ENTER ROAD BETWEEN SECTION 7 (LO AND SECTION 6, TURN LEFT PROCEED STRAIGHT, VIA AMAZULU HIGH SCHOOL, TURN LEFT AT ZEYETHU MOTORS SPARES. PROCEED STRAIGHT ON ROAD BETWEEN MADADENI HOSPITAL AND SECTION 6, TURN LEFT AT ZENZELE SHOPPING CENTRE ENTER ROAD BETWEEN SECTION 5 MADADENI HOSPITAL, PROCEED STRAIGHT TURN RIGHT ENTER ROAD SECTION 5 AND OPEN VELD, VIA CRIPPLE CENTRE, VIA CIRCUIT OFFICE, VIA AMAJUBA TECHNOLOGY CENTRE PROCEED STRAIGHT TURN LEFT, VIA AMAJUBA COLLEGE, VIA MAGISTRATES OFFICE, VIA MADADENI POLICE STATION PROCEED STRAIGHT ACROSS ROBOT, TURN RIGHT ON PASS ROAD, TO NEWCASTLE, VIA MATUKUSA NEW SETTLEMENT, TURN RIGHT KEYWAY ROBOT ENTER ASIPHEPHE ROAD PROCEED STRAIGHT ENTER ALBERT WESSELS DRIVE, VIA EMBHODINI PROCEED STRAIGHT VIA ENGINE GARAGE, PROCEED STRAIGHT, TURN RIGHT AT ROBOT INTO FARADAY STREET, VIA KADBRO VEHICLE TESTING ENTER HARDWICK STREET, TURN OR PROCEED STRAIGHT, TURN LEFT ALLEN STREET PROCEED STRAIGHT, TURN LEFT ALLEN STREET PROCEED STRAIGHT, TURN LEFT ALLEN STREET PROCEED STRAIGHT, TURN LEFT TALLEN STREET PROCEED STRAIGHT, TURN LEFT ALLEN STREET PROCEED STRAIGHT. TURN LEFT ALLEN STREET PROCEED STRAIGHT STRAIGHT STRAIGHT STRAIGHT STRAIGHT STRAIGHT STRAIGHT. RANK. RETURN SAME ROUTE TO P1 SECTION7.

12.26

2100F52207i010057635 - NEWCASTLE TO MONDLO
FROM APPROVED TAXI RANK IN NEWCASTLE PROCEED STRAIGHT ACROSS TERMINUS STREET INTO VOORTREKKER STREET, TURN LEFT AT
KIRKLAND STREET, TURN RIGHT AT ALLEN STREET PROCEED STRAIGHT, VIA ARBOR PARK SUBURB. TURN LEFT ENTER N11 ROAD, TURN RIGHT
INTO P483 ROAD VIA OSIZWENI TO UTRECHT, TURN RIGHT AT UTRECHT ROAD INTERSECTION ENTER ROAD R34 ROAD. PROCEED STRAIGHT AT BLOOD RIVER PROCEED STRAIGHT ACROSS R33 ROAD ENTER P54 ROAD TO NQUTHU, TURN LEFT AT KWAGRACE SHOPPING CENTRE PROCEED STRAIGHT ON THAT ROAD ENTER MONDLO. TURN LEFT TO MONDLO TAXI RANK. RETURN SAME ROUTE TO NEWCASTLE.

2100F52207GY10057636 - NEWCASTLE TO NQUTU 12.27

FROM APPROVES TAX IRANK IN NEWCASTLE PROCEED STRAIGHT ACROSS TERMINUS STREET INTO VOORTREKKER STREET, TURN LEFT AT KIRKLAND STREET, TURN RIGHT AT ALLEN STREET PROCEED STRAIGHT, VIA ARBOR PARK SUBURB, TURN LEFT ENTER N11 ROAD THEN TURN RIGHT INTO P483 ROAD VIA OSIZWENI ROAD TO UTRECHT, TURN RIGHT AT UTRECHT ROAD INTERSECTION ENTER R34 ROAD. PROCEED STRAIGHT AT BLOOD RIVER CROSSROAD PROCEED ACROSS R33 ROAD ENTER P54 ROAD TO NOUTHU APPROVED TAXI RANK DESTINATION, RETURN SAME ROUTE TO NEWCASTLE

12.28

2202BQ2207J810057637 - NEWCASTLE TO PAULPIETERSBURG
FROM NEWCASTLE TAXI RANK, PROCEED STRAIGHT ACROSS TERMINUS STREET INTO VOORTREKKER STREET PROCEED STRAIGHT, TURN LEFT AT
KIRKLAND STREET, TURN RIGHT AT ALLEN STREET PROCEED STRAIGHT VIA ARBOR PARK SUBURB, TURN LEFT ENTER N11 ROAD PROCEED
STRAIGHT, TURN RIGHT INTO P483 VIA OSIZWENI TO UTRECHT, TURN RIGHT AT UTRECHT ROAD INTERSECTION ENTER R34 ROAD PROCEED
STRAIGHT, TURN LEFT AT BLOOD RIVER ENTER R33 ROAD AND R34 PROCEED STRAIGHT TO VRYHEID, TURN LEFT AT STILWATER BP GARAGE
PROCEED STRAIGHT ENTER R33 ROAD TO PAULPIETERSBURG TURN RIGHT AT KRUGER STREET PROCEED STRAIGHT ENTER PAULPIETERSBURG TAXI RANK. RETURN SAME ROUTE TO NEWCASTLE

2202BQ2207JB10057638 - FROM NEWCASTLE TAXI RANK, PROCEED STRAIGHT ACROSS TERMINUS STREET INTO VOORTREKKER STREET PROCEED STRAIGHT, TURN LEFT AT KIRKLAND STREET, TURN RIGHT AT ALLEN STREET PROCEED STRAIGHT VIA ARBOR PARK SUBURB, TURN LEFT ENTER N11 ROAD PROCEED STRAIGHT, TURN RIGHT INTO PASS VIA OSIZWENI TO UTRECHT, TURN RIGHT AT UTRECHT ROAD INTERSECTION ENTER R34 ROAD PROCEED STRAIGHT, TURN LEFT AT STILWATER R35 ROAD AND R34 PROCEED STRAIGHT TO VRYHEID, TURN LEFT AT STILWATER BP GARAGE PROCEED STRAIGHT ENTER R33 ROAD TO PAULPIETERSBURG TURN RIGHT AT KRUGER STREET PROCEED STRAIGHT ENTER PAULPIETERSBURG TAXI RANK. RETURN SAME ROUTE TO NEWCASTLE

12.30

2202BQ2100HB10057641 - NEWCASTLE TO PONGOLA
FROM NEWCASTLE TAXI RANK. RETORIN SAME ROUTE TO NEWCASTLE.

2202BQ2100HB10057641 - NEWCASTLE TO PONGOLA
FROM NEWCASTLE TAXI RANK PROCEED STRAIGHT ACROSS TERMINUS STREET TURN LEFT AT KIRKLAND STREET TURN RIGHT AT ALLEN STREET
(MAIN STREET) PROCEED STRAIGHT TO ARBOR PARK SUBURB TURN LEFT ENTER N11 ROAD, PROCEED STRAIGHT TURN RIGHT INTO R483 TO
OSIZWENI, UTRECHT TURN RIGHT AT UTRECHT ROAD INTERSECTION ENTER R34 ROAD PROCEED STRAIGHT TURN LEFT AT BLOODRIVER ROAD
INTERSECTION ENTER R33 AND R34 PROCEED STRAIGHT TO STILWATER BP GARAGE TURN RIGHT AT CROSS ROAD BEFORE REACHING VRYHEID
PROCEED ON R34 TO BHEKZULU TOWNSHIP ENTER R69 ROAD TO LOUWSBURG TURN LEFT AT ROAD INTERSECTION ENTER R66 ROAD TO MAGUDU,
TURN LEFT ENTER N2 ROAD PROCEED STRAIGHT ENTER PONGOLA TAXI RANK RETURN SAME ROUTE TO NEWCASTLE.

12.31 2202BR2100F500057611 - MADADENI TO NEWCASTLE

FROM KWAHOFINA ECANAN SECTION NEW SETTLEMENT HOUSING AND THE RIVERSIDE PROCEED STRAIGHT ON ROAD BETWEEN SECTION 3 AND FROM KWAHOFINA ECANAN SECTION NEW SETTLEMENT HOUSING AND THE RIVERSIDE PROCEED STRAIGHT ON ROAD BETWEEN SECTION 3 AND RIVERSIDE HOUSING AT FOUR WAY STOP PROCEED STRAIGHT VIA METHODIST CHURCH VIA SECTION 1 CLINIC AND TAXI RANK, TURN RIGHT AT SECTION 1 RANK PROCEED STRAIGHT, TURN LEFT AT LUTHERAN CHURCH PROCEED STRAIGHT, TURN RIGHT EMBONGOLWENI CHURCH, VIA BP GARAGE, VIA AMAJUBA DISTRICT OFFICE IKHWEZI SECTION AND VIA SAPS STATION MADADENI AT ROBOT, TURN RIGHT TO INGAGANE INTERSECTION, TURN RIGHT AT THE ROBOT CROSSING INGAGANE RIVER VIA RAILWAY STATION MATUKUSA NEW TOWNSHIP AT KEYWAY MOTORS (MATUKUSA) ROBOT PROCEED STRAIGHT VIA RAILWAY STATION KARBOCHEM, TURN LEFT ENTER ROAD N11 AND TURN RIGHT INTO ALLEN STREET TO NEWCASTLE, VIA ARBOR PARK TOWN HOUSES, PROCEED ON ALLEN STREET TAXI RANK. RETURN WITH THE SAME ROUTE TO MADADENI TOWNSHIP.

TURN RIGHT AT KEYWAY MOTORS ROBOT INTO ALBERT WESSELS ROAD VIA EMABHODINI NEWCASTLE TEXTILE INDUSTRIES AND HEAVY ENGINEERING INDUSTRY, PROCEED STRAIGHT VIA ENGINE GARAGE. VIA FOUR WAY STOP PROCEED STRAIGHT, TURN RIGHT AT ROBOT VIA KARDBRO TESTING STATION, TURN RIGHT ENTER HARDWICK STREET, TURN LEFT AT KINGS HOTEL INTO HARDING STREET PROCEED STRAIGHT, TURN RIGHT AT BP GARAGE AND BRAD LOWS FURNISHERS, INTO ALLEN STREET PROCEED STRAIGHT, TURN LEFT AT KIRKLAND STREET, TURN RIGHT INTO VOORTREKKER STREET PROCEED STRAIGHT ACROSS TERMINUS STREET ENTER NEWCASTLE APPROVED TAXI RANK. RETURN WITH SAME ROUTE TO MADADENI TOWNSHIP.



LGKZNG33-2022-NOV

1)	Application Number: APP0146920	2)	Gazette Number: LGKZNG33-2022-NOV
3)	Applicant: NV MADONDA ID NO. 6706120294083 Association: IXOPO & DISTRICT TAXI ASSOCIATION	4)	Applicant Address: P O BOX 836 IXOPO
5)	Existing Licence Holder: NOT APPLICABLE ID NO. NOT APPLICABLE	6)	3276 Existing Licence Holder Address: NOT APPLICABLE
7)	Type of application: NEW OPERATING LICENCE	8)	Operating Licence Number: NOTAVAILABLE
9)	Vehicle Type: MINIBUS	10)	1 X 13 (SEATED) + 0 (STANDING)
11)	Region: HARRY GWALA		
12.1	22069U22068T10051090 - IXOPO TO PIETERMARITZBURG FROM IXOPO RANK, TURN RIGHT INTO P312 ROAD, TURN TO LEFT P5-2 ROARICHMOND, THORNVILLE INTO ALEXANDER ROAD, PIETERMARITZBURG TUTURN RIGHT INTO LANGALIBALELE (LONGMARKET) STREET, TURN LEFT INTAXI RANK AND RETURN TO IXOPO USING THE SAME ROUTE.	IRN LEFT	DURBAN ROAD - CHIEF ALBERT LUTHULI (COMMERCIAL) STREET,
12.2	22069U22069U00051091 - IXOPO TO BLAZIUS STORE		
	FROM IXOPO TAXI RANK, TURN RIGHT INTO P 312, TURN LEFT TO P23–1 PA DROPPING OF PASSENGERS AND RETURN TO IXOPO TAXI RANK USING TH		
12.3	22069U22069U00051092 - IXOPO TO HIGHFLATS		
	FROM IXOPO TAXI RANK TURN RIGHT INTO P312 ROAD, AFTER 2KM TURN F TURN LEFT INTO THE HIGHFLATS TAXI RANK. PICKING-UP AND DROPPING O SAME ROUTE AS THE FORWARD ROUTE.		
12.4	22069U22069U00051094 - IXOPO TO EMASAMINI		
	FROM IXOPO TAXI RANK RIGHT INTO P312 ROAD 1KM TURN LEFT INTO P23- ROAD P507 INTO P531 TO HELLA ROAD OR D166 SODO STORE OR D232 GO ALONG THE ROUTE. RETURN TO IXOPO USING THE SAME ROUTE		
12.5	22069U22069U00051095 - IXOPO TO HLANGANANI		
	FROM IXOPO TAXI RANK TURN RIGHT INTO P312 ROAD AFTER 1 KM TURN L HLANGANANI,P507,P114,D295. PICKING AND DROPPING OF PASSENGERS A		
12.6	22069U22069U00051096 - IXOPO TO LUFAFA		
	FROM IXOPO TAXI RANK TURN RIGHT INTO P23-1 ROAD AFTER 15KM TURN A3391 AND A3390 INTO LUFAFA. PICKING AND DROPPING PASSENGERS ALC		
12.7	22069U22069U00051097 - IXOPO TO MADZIKANE		
	FROM IXOPO TAXI RANK TURN RIGHT INTO P312 ROAD AFTER 1KM TURN LI P122 ROAD AND 6KM INTO P46 ROAD TO P8-3 ROAD TURN LEFT FROM P89 PASSENGERS), PROCEEDING INTO D141 ROAD TO MADZIKANE LOCATION. IXOPO USING THE SAME ROUTE AS FORWARD ROUTE.	ROAD IN	TO CREIGHTON VILLAGE (PICKING AND DROPPING OF
12.8	22069U22069U00051098 - IXOPO TO MAHEHLE		
	FROM IXOPO TAXI RANK, TURN RIGHT INTO P312 ROAD AFTER 1KM TURN L ROAD AFTER ABOUT 8KM ON P122 TURN LEFT INTO D380 ROAD 3KM TURN PASSENGERS ALONG THE ROUTE. RETURN TO IXOPO USING THE SAME RO	RIGHT IN	O P23?1 ROADAMD AFTER ABOUT 30KM TURN LEFT INTO P122 NTO D724 ROAD TO MAHEHLE. PICKING ND DROPPING OF
12.9	22069U22069U00051099 - IXOPO TO EMAZABEKWENI		
	IXOPO TO EMAZABEKWENI TURN RIGHT INTO P312 ROAD FROM P 312 ROAI ROAD ABOUT 8KM TURN RIGHT INTO A2350 ROAD OR LEFT INTO D960 ROAI IXOPO USING THE SAME ROUTE.	D TURN I D.PICKIN	RIGHT INTO P222 ROAD ABOUT 20KM TURN RIGHT INTO P112 IG AND DROPPING PASSENGERS ALONG THE ROUTE. RETUN TO
12.10	22069U22069U00051100 - IXOPO TO NOKWEJA		
	FROM IXOPO TAXI RANK TURN LEFT INTO P312 ROAD TURN INTO P408 RO. 10KM AND TURN LEFT INTO P112 ROAD, PROCEED ABOUT 10KM AND TURN PASSENGERS ALONG THE ROUTE. RETURN TO IXOPO USING THE SAME RO	LEFT IN	
12.11	22069U22069U00051102 - IXOPO TO SANDANEZWE FARM		
	FROM IXOPO TAXI RANK, TURN RIGHT INTO P312 ROAD AND TURN LEFT IN INTO D818 TO SANDANEZWE FARM. NO PICKING AND DROPPING PASSENG		
12.12	22069U2206A010051101 - IXOPO TO RICHMOND FROM IXOPO TAXI RANK TURN RIGHT INTO P312 AFTER 1KM TURN LEFT IN' PROCEED TO SHEPTONE STREET AND NELSON STREET TAXI RANKS, NO P IXOPO USING THE SAME ROUTE.		
12.13	22069U2206LS10051133 - IXOPO TAXI RANK TO DURBAN.		
	FROM IXOPO RANK, TURN RIGHT INTO P312 ROAD, TURN TO LEFT P5-2 ROATHORNVILLE INTO DURBAN ROAD, INTO N3, PASS TOLLGATE, INTO OLD DULEFT INTO WEST STREET, LEFT INTO BROOK STREET RANK 68B. OFFLOAD	TCH RO	AD, LEFT INTO MARKET STREET, PASS BEREA RAILWAY STATION,
12.14	22069U3202D410051093 - IXOPO TO UMZIMKULU		
	FROM IXOPO TAXI RANK TURN THE LEFT INTO P312 ROAD AFTER 2KM TURI TUN LEFT INTO UMZIMKULU TAXI RANK. PICKING AND DROPPING OF PASSE ROUTE		
		_	



LGKZNG33-2022-NOV

9) Applicant: NY MADONDA 18 NO. 6706 120294083 Association: IXOPO & DISTRICT TAXI ASSOCIATION 3276 5) Existing Licence Holder: NOT APPLICABLE 19 OF 18 STATE	1)	Application Number: APP0146923	2)	Gazette Number: LGKZNG33-2022-NOV
ID NO. 6706120294083 ASSOCIATION DISTRICT TAXI ASSOCIATION DISTRICT TA	· .	Applicant: NV MADONDA	•	Applicant Address:
5) Existing Licence Holder: NOT APPLICABLE (9) Existing Licence Number: NOT APPLICABLE (NOT APPLICABLE) 7) Type of application: NEW OPERATING LICENCE (8) Operating Licence Number: NOTAVAILABLE (10) Type: MINIBUS (10) 1.X 15 (SEATED) + 0 (STANDING) 11) Region: HARRY GWALA (11) Region: HARRY GWALA (12) Region: HARRY GWALA (11) Region: HARRY GWALA (11) Region: HARRY GWALA (12) Region: HARRY GWA	,	ID NO. 6706120294083	-,	P O BOX 836
Type of application: NEW OPERATING LICENCE 9) Vehicle Type: MINIBUS 10) 1 X 16 (SEATED) + 0 (STANDING) 12) 1 Z0080422085110951090- LVOPO TO PIETEMARITIZBURG 12) 1 X 16 (SEATED) + 0 (STANDING) 12) 1 Z0080422085110951090- LVOPO TO PIETEMARITIZBURG 12) 1 Z0080422085110951090- LVOPO TO PIETEMARITIZBURG 12) 1 X 16 (SEATED) + 0 (STANDING) 12) 1 Z0080422085110951090- LVOPO TO PIETEMARITIZBURG 12) 1 X 16 (SEATED) + 0 (STANDING) 12) 1 REGION MORO FRAME, TURN RIGHT INTO APEXANDER ROAD, PIETEMARITIZBURG TURN LEFT OURS AND ROAD CHIEF A LEBERT LUTHAULI (COMMERCIAL) STUDNING RIGHT INTO LANGA MELLE EL GOMBARKET) STREET, TURN LEFT INTO BOSHOFF STREET, INTO PROFESSOR NYMMERZ (SYMMONDS), CI 12) 220804220904000051091- LVOPO TO BLAZIUS STORIE FROM KINOPO TAXI RANK, TURN RIGHT INTO P 312, TURN LEFT TO P23-1 PASSING DONNYBROOK VILLAGE TO BLAZIUS STORIE, WITH PICKING A RIGHT PROFESSOR MORE STANDERS, AND RETURN TO BOSHOFF ATS AND ROUTE. 12) 220804220904000051092- LVOPO TO BLAZIUS STORIE 13) 22080422090400051092- LVOPO TO BLAZIUS STORIE 14) FROM KINOPO TAXI RANK TURN RIGHT INTO P 312, TURN LIFET TO P23-1 PASSING DONNYBROOK VILLAGE TO BLAZIUS STORIE, WITH PICKING A 15) PROM KINOPO TAXI RANK TURN RIGHT INTO P 312 ROAD, AFTER 2KM TURN RIGHT INTO P 22-2 ROAD TO HIGHELATS AND ABOUT 290M FROM INC 16) PROFESSOR AND RETURN TO REPORT AND REPORT AN				3276
9. Vehicle Type: MINIBUS 10. 1 X 15 (SEATED) + 0 (STANDING) 11. Region: HARRY GWALA 12.1 2208042208010081009: IXOPO TO PIETERMARITZBURG FROM IXOPO RANK, TURN RIGHT INTO P312 ROAD, PIETERMARITZBURG TURN LEFT DURBAN ROAD, CHIEF ALBERT LUTHULI (COMMERCIAL) STURN RIGHT INTO LARGALIBAR LE IL CONGAMANET) STREET, TURN LEFT INTO EOSHOFF STREET, INTO PROFESSOR NYEMBEZ (SYMMONDS) CITURN RIGHT INTO LARGALIBAR LE IL CONGAMANET) STREET, TURN LEFT TO BOSHOFF STREET, INTO PROFESSOR NYEMBEZ (SYMMONDS) CITURN RIGHT INTO LARGALIBAR LE IL CONGAMANET) STREET, TURN LEFT TO BOSHOFF STREET, INTO PROFESSOR NYEMBEZ (SYMMONDS) CITURN RIGHT INTO LARGALIBAR LE IL CONGAMANET) STREET, TURN LEFT TO BOSHOFF STREET, INTO PROFESSOR NYEMBEZ (SYMMONDS) CITURN RIGHT INTO LARGALIBAR LE IL CONGAMANET) STREET, TURN LEFT TO BOSHOFF STREET, INTO PROFESSOR NYEMBEZ (SYMMONDS) CITURN LEFT TO P22-1 PASSING DONNYBROOK VILLAGE TO BLAZIUS STORE, WITH PICKING & DONPHING OF PASSENDAGERS AND RETURN TO DONE OF TAXI RANK TURN RIGHT INTO P 912 ROAD, AFTER 28M TURN RIGHT INTO P22-2 ROAD TO MIGHFLATS AND ABOUT 258M FROM IXO TURN LEFT INTO THE HIGHEAUS TO AND	5)		6)	
12.1 22690/2208910051090 - IXOPO TO PIETERMARITZBURG FROM MOOP DAME, TURN RIGHT INTO P312 ROAD, TURN TO LEFT P3-2 ROAD (R 56) CROSSING UMKOMAAS RIVER BRIDGE; PASS OUTSIDE RICHMOND, THORNWILLE RITO ALEXANDER ROAD, PIETERMARITZBURG TURN LEFT DUBBAN ROAD. CHIEF A LEBRIT LUTHLUL GOMENICAL. TURN RICHMOND, THORNWILLE RITO ALEXANDER ROAD, PIETERMARITZBURG TURN LEFT DUBBAN ROAD. CHIEF A LEBRIT LUTHLUL GOMENICAL. TURN RICHMOND, THORNWILLE RITO ALEXANDER ROAD, PIETERMARITZBURG TURN LEFT TO BOSCHOFF STREET, INTO PROFESSOR NYEMBEZ (SYMMONDS) OF THE ROAD MOOP TARI RANK, TURN RICHT INTO P312, TURN LEFT TO P32-1 PASSING DOMYSBROOK VILLAGE TO BLAZIUS STORE, WITH PICKING & PROOF MOOP TARI RANK, TURN RICHT INTO 10 XCPOT TAXI RANK USING THE SAME ROUTE. 2.22690/22090/00051092 - IXOPO TO HIGHELATS FROM MOOP TAXI RANK TURN RICHT INTO 10 XCPOT TAXI RANK USING THE SAME ROUTE. FROM MOOP TAXI RANK TURN RICHT TO TO SYED ROAD, AFTER RKM TURN RIGHT INTO P22-2 BOAD TO HIGHELATS AND ABOUT 28KM FROM IXO TURN LEFT INTO THE HIGHELATS TAXI RANK. PICKING-UP AND DIROPPING OFF OF PASSENGERS ALONG THE ROUTE. RETURN TO IXOPO USING SAME ROUTE. STORE TO THE RICHTLAND RICHT TAXI RANK PICKING-UP AND DIROPPING OFF OF PASSENGERS ALONG THE ROUTE. RETURN TO IXOPO USING SAME ROUTE. STORE TO THE RICHTLAND RICHTLAND RICHTLAND TO THE ROUTE RETURN TO IXOPO USING SAME ROUTE. STORE THE ROUTE RETURN TO IXOPO USING AND PROOF TAXI RANK TRUTH RICHT TO TO THE ROUTE OF THE ROUTE. RETURN TO IXOPO USING ALONG THE ROUTE. RETURN TO IXOPO USING THE ABOUT TO THE ROUTE. 2.26600/220600/02061005 - IXOPO TO HANGAMANI FROM MOOP TAXI RANK TURN RICHT TO P312 ROAD AFTER 1 KM TURN LEFT INTO P23-1 ROAD AND ALTERNATIVE ROAD TO 12.5 226600/220600/02061005 - IXOPO USING THE SAME ROUTE 12.6 226600/220600/02061005 - IXOPO TO MADZIKANE FROM MOOP TAXI RANK TURN RICHT INTO P23-1 ROAD AFTER 1 KM TURN LEFT INTO P23-1 ROAD AND ALTERNATIVE ROAD INTO LUFFAR ASSA ASSI 1 AND ASSAS INTO LUFFAR. PICKING AND DIPOPING PASSENGERS ALONG THE ROUTE. RETURN TO IXOPO USING THE SAME ROUTE 12.7 226600/220600	l '		,	• •
FROM IXOPO TANK, TURN RIGHT INTO P312 ROAD, TURN TO LEFT P5-2 ROAD (R 56) CROSSING UMKOMAS RIVER BRIDGE: PASS OUTSIDE RICHMOND, THORNULE INTO ALEXANDER ROAD, PIETERMARTIZBURG TURN LEFT DURBAN ROAD - CHIEF ALBERT LUTHLU ICOMMERCIAL) ST TAXI RANK AND RETURN TO IXCRO USING THE SAME ROUTE. 12.2 22058U22058U00051091 - IXOPO TO BLAZIUS STORE FROM IXOPO TAXI RANK, TURN RIGHT INTO P312 TURN LEFT INTO BOSHOPF STREET, INTO PHOFESSOR NYEMBEZ (SYMMONDS) CI TAXI RANK AND RETURN TO IXCRO USING THE SAME ROUTE. 12.3 22058U22059U00051091 - IXOPO TO BLAZIUS STORE FROM IXOPO TAXI RANK, TURN RIGHT INTO P312 TURN LEFT TO P23-1 PASSING DONNYBROOK VILLAGE TO BLAZIUS STORE, WITH PICKING A. ROPPHING OF PASSENGERS AND RETURN TO IXOPO TAXI RANK USING THE SAME ROUTE. 12.4 22059U22059U00051092 - IXOPO TO HEIGHFLATS 12.5 ROUTE AND THE FORWARD ROUTE. 12.5 ROUTE RETURN TO HEIGHFLATS TAXI RANK PICKING-UP AND DROPPHING OFF OF PASSENGERS ALONG THE ROUTE. RETURN TO DYOU USING THE PINOT P412 BENEFICE AT SAME ROUTE. 12.4 22059U22059U00051092 - IXOPO TO HEIGHFLATS SAME ROUTE. 12.5 ROUTE AS THE FORWARD ROUTE. 12.6 ROUTE AS THE FORWARD ROUTE. 12.6 ROUTE RETURN TO BYOUR DISSOON STORE OR DS2S GOYINTABA KRALL EMASAMINI, PICKING AND DROPPHING P5-PASSENGERS ALONG THE ROUTE. RETURN TO DYOU USING THE SAME ROUTE. 12.5 22059U22059U00051093 - IXOPO TO HELAR ROUTE DISSOON STORE OR DS2S GOYINTABA KRALL EMASAMINI, PICKING AND DROPPHING PASSENGERS ALONG THE ROUTE. RETURN TO P14 ROAD OR ALTERNATIVE ROAD TO HAND AND ALTERNATIVE ROAD TO HAND ALTERNATIVE ROAD TO HAND AND ALTERNATIVE ROAD TO HAND		· · · · · · · · · · · · · · · · · · ·	10)	1 X 15 (SEATED) + 0 (STANDING)
FROM MOOP DAMY. TURN RIGHT INTO P312 ROAD TURN TO LEET PS, 2 ROAD, PL 80 (ROSSING LIMICOMARS RIVER BRIDGE, PASS OUTSIDE THROMOND). THORNITURE LINTO LANGAURANCE (CONGRAPHED) THROUGH THROUGH AND THROMOND THROMOND CHARGA LINTO LANGAURANCE (CONGRAPHED). THE SAME ROUTE LINTO BOSHOFF STREET, INTO PROFESSOR NYEMBEZ (SYMMONDS). CI TAKI RANK AND RETURN TO KOKPO USING THE SAME ROUTE. 12.2 20680122080100051091 - INCPO TO BLAZIUS STORE FROM MOOP TAKI BANK TURN RIGHT INTO P312 TURN LEFT TO P23-1 PASSING DONNYBROOK VILLAGE TO BLAZIUS STORE, WITH PICKING & BROPPING OF PASSENGERS AND RETURN TO KKOPO TAKI RANK USING THE SAME ROUTE. 12.3 20680122080100051092 - INCPO TO BLAZIUS STORE FROM MOOP TAKI BANK TURN RIGHT INTO P312 ROAD. AFTER RIGH TURN RIGHT INTO 22-2 ROAD TO HIGH-LATS TAKI RANK HORNING-UP AND DROPPING OF PASSENGERS AND RETURN TO KKOPO TAKI BANK TURN RIGHT INTO P312 ROAD. AFTER RIGHT THROW RIGHT INTO THE RIGHT ATS TAKI RANKH PICKING-UP AND DROPPING OFF OF PASSENGERS ALONG THE ROUTE. RETURN TO INCOPO THE THROM THE TIME THROW THE RIGHT INTO THE RIGHT ATS TAKI RANKH PICKING-UP AND DROPPING OFF OF PASSENGERS ALONG THE ROUTE. RETURN TO INCOPO USING SAME ROUTE AS THE FORWARD ROUTE. 12.4 22080122080100051093 - INCOPO TO BEASAMIN 13.4 22080122080100051093 - INCOPO TO BEASAMIN 14.4 22080122080100051093 - INCOPO TO BEASAMIN 15.5 220801220090100051094 - INCOPO TO BEASAMIN TURN LEFT INTO P32-3 ROAD ARD TURN RIGHT INTO P14 ROAD OR ALTERNATIVE ROAD TO ALANG THE ROUTE. RETURN TO CHARLAGE AND THE ROUTE. RETURN TO P14 ROAD OR ALTERNATIVE ROAD TO ALANG THE ROUTE. RETURN TO CHARLAGE AND THE ROUTE RETURN TO P14 ROAD ARD ATTERS I WAS TURN LEFT INTO P23-1 ROAD AND ALTERNATIVE ROAD TO ALANG MANANCH PASSENDERS ALONG THE ROUTE. RETURN ROUTE TO KNOP OUR SING THE SAME ROUTE 12.5 220801220080100051096 - INCOPO TO LULFAFA FROM MOOP TAKI BANK TURN RIGHT INTO P312 ROAD AFTER I KIM TURN LEFT INTO P33-1 ROAD AND ALTERNATIVE ROAD TURN LEFT INTO P32-1 ROAD AND ALTERNATIVE ROAD TO THE SAME ROUTE. P142 ROAD AND ALTERNATIVE ROAD TO THE SAME ROUTE. P	<u> </u>			
RICHMOND, THORWILLE INTO ALEXANDER ROAD, PIETERMARTZUIGN LET INTO DOSHOP STREET, INTO PROFESSOR NYMIGEZ (SYMMONDS) CITURE INTO BUSINGE STREET, INTO PROFESSOR NYMIGEZ (SYMMONDS) CITURE INTO BUSINGE STREET, INTO PROFESSOR NYMIGEZ (SYMMONDS) CITURE INTO BUSINGE STREET, INTO PROFESSOR NYMIGEZ (SYMMONDS) CITURE INTO PROFESSOR NYMIGEZ (SYMMONDS) CITURE INTO PROFESSOR NATIONAL STREET, INTO PROFESSOR NYMIGEZ (SYMMONDS) CITURE INTO PROFESSOR NATIONAL STREET, INTO PROFESSOR NYMIGEZ (SYMMONDS) CITURE INTO PROFESSOR NATIONAL STREET, INTO PROFESSOR NATIONAL TO STREET INTO PROFESSOR NYMIGEZ (SYMMONDS) CITURE INTO PROFESSOR NATIONAL PROFESSOR NYMIGEZ (SYMMONDS) CITURE INTO PROFESSOR NATIONAL PROFESSOR NATIONAL PROFESSOR NATIONAL CONTROL OF STREET INTO PROFESSOR NYMIGEZ (SYMMONDS) CITURE INTO PROFESSOR NATIONAL PROFESSOR NATIONAL CONTROL PROFESSOR NYMIGEZ (SYMMONDS) CITURE INTO PROFESSOR NYMIGEZ (SYMMONDS) CITURE PROFESSOR NYMIGEZ (SYMMON	12.1			
FROM IXOPO TAXI RANK. TURN RIGHT INTO P312, TURN LEFT TO P23-1 PASSING DONNYBROOK VILLAGE TO BLAZIUS STORE, WITH PICKING & DROPPING OF PASSENGERS AND RETURN TO IXOPO TAXI RANK USING THE SAME ROUTE. FROM IXOPO TAXI RANK TURN RIGHT INTO P312 ROAD, AFTER RM TURN RIGHT INTO P22-2 ROAD TO HIGHFLATS AND ABOUT 25KM FROM IXOPO TAXI RANK TURN RIGHT INTO P23-2 ROAD TO HIGHFLATS AND ABOUT 25KM FROM IXOPO TAXI RANK TURN RIGHT INTO P312 ROAD, AFTER RM TURN RIGHT INTO P22-2 ROAD TO HIGHFLATS AND ABOUT 25KM FROM IXOPO TO SAME ROUTE. AS THE FORWARD ROUTE. 12-4 20609122009100051094. LYOPO TO CHASAMINI FROM IXOPO TAXI RANK RIGHT INTO P312 ROAD IXIK TURN LEFT INTO P23-1 ROAD ABOUT 25KM TURN RIGHT INTO P114 ROAD OR ALTERNATIN ROAD P30 INTO P351 TO HELLA ROAD OR D108 SODO STORE OR D222 GOVINTABA KRALL EMASAMINI. PICKING AND DROPPING PASSENGERS ALONG THE ROUTE. RETURN TO IXOPO USING THE SAME ROUTE 12-5 20609122009100051095. LYOPO TO HANGANNI FROM IXOPO TAXI RANK TURN RIGHT INTO P312 ROAD AFTER I RM TURN LEFT INTO P23-1 ROAD AND ALTERNATIVE ROAD TO HANGAMANI, P307/P I I ALDES. PICKING AND DROPPING OF PASSENGERS ALONG THE ROUTE. RETURN ROLTE TO IXOPO USING THE SAME ROUTE 12-6 20609122009100051009- IXOPO TO UJAPAA FROM IXOPO TAXI RANK TURN RIGHT INTO P312 ROAD AFTER I RM TURN LEFT INTO P23-1 ROAD AND ALTERNATIVE ROAD TO HANGAMANI P307/P I I ALDES. PICKING AND DROPPING OF PASSENGERS ALONG THE ROUTE. RETURN ROLTE TO IXOPO USING THE SAME ROUTE 12-7 22669122009100051009- IXOPO TO IMADIX RANK TO P312 ROAD AFTER I RM TURN LEFT INTO D33 ROAD AND ALTERNATIVE ROAD TO THE SAME ROUTE FROM IXOPO TAXI RANK TURN RIGHT INTO P312 ROAD AFTER I RM TURN LEFT INTO D31 ROAD AND ALTERNATIVE ROAD TO RANK TO THE ROUTE. RETURN ROLD ROAD TO INTO RESORD TO INTO RESORD ROAD TO ROAD TO INTO RESORD ROAD TO INTO RESORD ROAD TO ROAD TO RANK THE ROUTE. RETURN TO D312 ROAD AND TO P31		RICHMOND, THORNVILLE INTO ALEXANDER ROAD, PIETERMARITZBURG TU TURN RIGHT INTO LANGALIBALELE (LONGMARKET) STREET, TURN LEFT INT	RN LEFT	DURBAN ROAD - CHIEF ALBERT LUTHULI (COMMERCIAL) STREET,
DROPPING OF PASSENGERS AND RETURN TO IXOPO TAXI RANK USING THE SAME ROUTE. 2.2 260901220690100015092 - IXOPO TO HIGHFLATS FROM IXOPO TAXI BANK TURN RIGHT INTO P312 ROAD, AFTER 2KM TURN RIGHT INTO P22-2 ROAD TO HIGHFLATS AND ABOUT 25KM FROM IXO SAME ERUTE AS THE FIGHERAD HOUTE. 2.20991220690100051094 - IXOPO TO EMASAMINI FROM IXOPO TAXI RANK RIGHT INTO P312 ROAD IKM TURN LEFT INTO P23-1 ROAD ABOUT 25KM TURN RIGHT INTO P114 ROAD OR ALTERNATIN ROAD P507 INTO P331 TO HELLA ROAD OR DISING THE SAME ROUTE 2.20991220690100051095 - IXOPO TO HANGANANI FROM IXOPO TAXI RANK RIGHT INTO P312 ROAD IKM TURN LEFT INTO P23-1 ROAD ABOUT 25KM TURN RIGHT INTO P114 ROAD OR ALTERNATIN ROAD P507 INTO P331 TO HELLA ROAD OR DISING THE SAME ROUTE 2.20991220690100051095 - IXOPO TO HANGANANI FROM IXOPO TAXI RANK TURN RIGHT INTO P312 ROAD AFTER 1 KM TURN LEFT INTO P23-1 ROAD AND ALTERNATIVE ROAD TO HANGANANI P507/P114.D2925 - PICKING AND DROPPING OF PASSENGERS ALONG THE ROUTE. RETURN ROUTE TO IXOPO USING THE SAME ROL 2.20991220690100051096 - IXOPO TO LUFAFA FROM IXOPO TAXI RANK TURN RIGHT INTO P312 ROAD AFTER 1 KM TURN LEFT INTO P23-1 ROAD AND ALTERNATIVE ROAD TO HANGANANI P507/P114.D2925 - PICKING AND DROPPING OF PASSENGERS ALONG THE ROUTE. RETURN ROUTE TO IXOPO USING THE SAME ROLT. 2.20991220690100051096 - IXOPO TO LUFAFA FROM IXOPO TAXI RANK TURN RIGHT INTO P312 ROAD AFTER 1 KM TURN LEFT INTO P32-1 ROAD AND ALTERNATIVE ROAD INTO LUFAFA A339 A3391 AND A3390 INTO LUFAFA PICKING AND DROPPING PASSENGERS ALONG THE ROUTE. RETURN TO IXOPO USING THE SAME ROUTE. 2.20991220690100051096 - IXOPO TO MADELIKANE FROM IXOPO TAXI RANK TURN RIGHT INTO P312 ROAD AFTER 1 KM TURN LEFT INTO P23-1 ROAD AROUT SKM ON THE P318 ROAD TURN LEFT INTO P32-1 ROAD ABOUT SKM ON THE P318 ROAD TURN LEFT INTO P32-1 ROAD ABOUT SKM ON THE P318 ROAD TURN LEFT INTO P32-1 ROAD ABOUT SKM TURN P318 ROAD TURN LEFT INTO P32-1 ROAD ABOUT SKM TURN P318 ROAD TURN LEFT INTO P32-1 ROAD ABOUT SKM TURN RIGHT INTO P318 ROAD TO MADELIKE P114 ROAD TO MADELIKE. P124 ROAD ABOUT SKM TURN	12.2	22069U22069U00051091 - IXOPO TO BLAZIUS STORE		
FROM IXOPO TAXI RANK TURN RIGHT INTO P312 ROAD, AFTER 2KM TURN RIGHT INTO P22-2 ROAD TO HIGHFLATS AND ABOUT 25KM FROM IXO TURN LEFT INTO THE HIGHFLATS TAXI RANK PICKING-UP AND DROPPING OFF OF PASSENGERS ALONG THE ROUTE. RETURN TO IXOPO USING SAME ROOTE AS THE FORWARD ROUTE. 2.026912220690100051094 - IXOPO TO EMASAMINI PROM IXOPO TAXI RANK RIGHT INTO P312 ROAD IKM TURN LEFT INTO P23-1 ROAD ABOUT 25KM TURN RIGHT INTO P114 ROAD OR ALTERNATIN ROAD P507 INTO P531 TO HELLA ROAD OR D 168 SODO STORE OR D222 GOVINTABA KRALL EMASAMINI, PICKING AND DROPPING PASSENGERS ALONG THE ROUTE. RETURN TO IXOPO USING THE SAME ROUTE 1.25 2009012206901000051096 - IXOPO TO HLANGAMANI FROM IXOPO TAXI RANK TURN RIGHT INTO P312 ROAD AFTER 1 KM TURN LEFT INTO P23-1 ROAD AND ALTERNATIVE ROAD TO HLANGAMANI P507 P114 D2925. PICKING AND DROPPING OF PASSENGERS ALONG THE ROUTE RETURN ROUTE TO IXOPO USING THE SAME ROL 1.26 20691220690100051096 - IXOPO TO LUFAFA. FROM IXOPO TAXI RANK TURN RIGHT INTO P32-1 ROAD AFTER 1 KM TURN LIGHT INTO P32-1 ROAD AND ALTERNATIVE ROAD TO HLANGAMANI P507 P114 D2925. PICKING AND DROPPING OF PASSENGERS ALONG THE ROUTE. RETURN ROUTE TO IXOPO USING THE SAME ROL 1.27 206901220690100051096 - IXOPO TO LUFAFA. FROM IXOPO TAXI RANK TURN RIGHT INTO P32-1 ROAD AFTER 1 KM TURN LIGHT INTO D44 ROAD AND ALTERNATIVE ROAD INTO LUFAFA A339 A3391 AND A3390 INTO LUFAFA. PICKING AND DROPPING PASSENGERS ALONG THE ROUTE. RETURN TO IXOPO USING THE SAME ROUTE. 1.27 206901220690100051096 - IXOPO TO MADELIKANE FROM IXOPO TAXI RANK TURN RIGHT INTO P32-1 ROAD AFTER 1 KM TURN LEFT INTO P23-1 ROAD AROUT 3KM ON THE P23-1 ROAD TURN LEFT INTO P23-1 ROAD AND ARM THO P34 ROAD TO P38 ROAD TURN LEFT INTO P35-1 ROAD AROUT 3KM ON THE P23-1 ROAD TURN LEFT INTO P35-1 ROAD AROUT 3KM ON THE P23-1 ROAD TURN LEFT INTO P35-1 ROAD AFTER 1 KM TURN LEFT INTO P32-1 ROAD AROUT 3KM TURN LEFT INTO P32-1 ROAD AFTER 1 KM TURN LEFT INTO P32-1 ROAD AROUT 3KM TURN RIGHT INTO P32-1 ROAD TO MAHEHLE. PICKING AND PROPPING OF PASSENGERS ALONG THE ROUTE. RETURN TO IXOPO US				
TURN LEFT INTO THE HIGHFLATS TAXI RANK, PICKING-UP AND DROPPING OF OF PASSENGERS ALONG THE ROUTE. RETURN TO IXOPO USING SAME ROUTE AS THE FORWARD ROUTE. 12.4 22059U22059U00051094 - IXOPO TO EMASAMINI ROUTE OF THE PASSENGERS ALONG THE ROUTE RETURN TO POST AND AND ROUTE AS TO THE ROUTE RETURN TO POST AND AND ROUTE AS TO THE ROUTE RETURN TO POST AND AND ROUTE ROUTE RETURN TO DOOR OF DIRES SODO STORE OR DOZE GOVINTABA KRALL EMASAMINI. PICKING AND DROPPING PASSENGERS ALONG THE ROUTE RETURN TO DOOR OF THE ROUTE RETURN TO POST AND ROUTE ROUTE RETURN ROUTE TO IXOPO USING THE SAME ROUTE. 12.5 22059U22059U00051095 - IXOPO TO HANGANANI PROMIT ALOSS PROVING AND DROPPING OF PASSENGERS ALONG THE ROUTE. RETURN ROUTE TO IXOPO USING THE SAME ROUTE. 12.6 22059U22059U00051096 - IXOPO TO LUFAFA. FROM IXOPO TAXI RANK TURN RIGHT INTO P23 - I ROAD AFTER 15KM TURN RIGHT INTO D44 ROAD AND ALTERNATIVE ROAD INTO LUFAFA A339 A3391 AND A3399 INTO LUFAFA PICKING AND DROPPING PASSENGERS ALONG THE ROUTE. RETURN ROUTE TO IXOPO IS THE SAME ROUTE. 12.7 22059U22059U00051097 - IXOPO TO MADZIKANE FROM IXOPO TAXI RANK TURN RIGHT INTO P23 - I ROAD AFTER 15KM TURN RIGHT INTO D23 ROAD AND ALTERNATIVE ROAD INTO LUFAFA PASSENGERS ALONG THE ROUTE. RETURN TO KNO N THE P23 ROAD TURN LEFT INTO P23 ROAD ADD IXON ON THE P23 ROAD TURN LEFT INTO P23 ROAD ADD IXON ON THE P23 ROAD TURN LEFT INTO P23 ROAD ADD IXON ON THE P23 ROAD TURN LEFT INTO P23 ROAD ADD ROW THE ROUTE AS FORWARD ROUTE. 12.8 22059U22059U00051097 - IXOPO TO MADZIKANE FROM IXOPO TAXI RANK TURN RIGHT INTO P312 ROAD AFTER 15KM TURN LEFT INTO P231 ROAD ADDUT 30KM ON THE P231 ROAD TURN LEFT INTO P12 ROAD ARD ROUTE AS FORWARD ROUTE. 12.9 22059U22059U00051097 - IXOPO TO MADZIKANE FROM IXOPO TAXI RANK TURN RIGHT INTO P312 ROAD AFTER 15KM TURN LEFT INTO D231 ROAD DAD ADDUT 30KM ON THE ROUTE RETURN TO P12 ROAD ARD THE ROUTE AS FORWARD ROUTE. 12.10 22059U22059U00051099 - IXOPO TO MAZEBEKWENI 12.11 AND ADDUT AS A R	12.3	22069U22069U00051092 - IXOPO TO HIGHFLATS		
FROM IXOPO TAXI RANK RIGHT INTO P312 ROAD 1KM TURN LEFT INTO P23-1 ROAD ABOUT 25KM TURN RIGHT INTO P114 ROAD OR ALTERNATIVE ROAD P607 INTO P331 TO LEILAR ROAD OR D166 SODO STORE OR D232 GOVINTABA KRALL EMASAMINI. PICKING AND DROPPING PASSENGERS ALONG THE ROUTE. RETURN TO IXOPO USING THE SAME ROUTE. 12.5 22069U22069U00051095 - IXOPO TO HLANGANANI FROM IXOPO TAXI RANK TURN RIGHT INTO P312 ROAD AFTER 1 KM TURN LEFT INTO P23-1 ROAD AND ALTERNATIVE ROAD TO HLANGANANI. P907 P114.0295. PICKING AND DROPPING OF PASSENGERS ALONG THE ROUTE. RETURN ROUTE TO IXOPO USING THE SAME ROL 12.6 22069U22069U0051096 - IXOPO TO LUFFAR FROM IXOPO TAXI RANK TURN RIGHT INTO P32-1 ROAD AFTER 15KM TURN RIGHT INTO D64 ROAD AND ALTERNATIVE ROAD INTO LUFAFA A339 A3391 AND A3390 INTO LUFAFA PICKING AND DROPPING PASSENGERS ALONG THE ROUTE. RETURN TO IXOPO IS THE SAME ROUTE. 12.7 22069U22069U0051097 - IXOPO TO MADZIKANE FROM IXOPO TAXI RANK TURN RIGHT INTO P312 ROAD AFTER 15KM TURN LEFT INTO P231 ROAD ABOUT 30KM ON THE P231 ROAD TURN LEFT INTO P23 ROAD BOWN INTO P46 ROAD BOWN INTO P46 ROAD DROPPING OF PASSENGERS, PICKEDEDING INTO D14 ROAD TO MADZIKANE LCCATION. PICKING AND DROPPING OF PASSENGERS, PICKEDEDING INTO D14 ROAD TO MADZIKANE LCCATION. PICKING AND DROPPING PASSENGERS ALONG THE ROUTE. RETURN TO D15 ROAD TO MADZIKANE LCCATION. PICKING AND DROPPING PASSINGERS ALONG THE ROUTE AS FORWARD ROUTE. 12.8 22069U22069U00051098 - IXOPO TO MAHEHLE FROM IXOPO TAXI RANK. TURN RIGHT INTO P312 ROAD AFTER RIM TURN LEFT INTO P237 ROADAMD AFTER ABOUT 30KM TURN LEFT INTO P12 ROAD AFTER ABOUT 30KM TURN LEFT INTO P12 ROAD AFTER ABOUT 30KM TURN RIGHT INTO P24 ROAD TO MAHEHLE PICKING ND DROPPING OF PASSENGERS ALONG THE ROUTE. RETURN TO IXOPO USING THE SAME ROUTE. 12.9 22069U22069U00051099 - IXOPO TO EMAZABEKWENI IXOPO USING THE SAME ROUTE. 12.10 22069U22069U00051099 - IXOPO TO MAHEHLE FROM IXOPO TAXI RANK TURN RIGHT INTO P312 ROAD AFTER IXM TURN RIGHT INTO P322 ROAD ABOUT 30KM TURN RIGHT INTO P312 ROAD PASSENGERS ALONG THE ROUTE. RETURN TO IXOPO USING THE		TURN LEFT INTO THE HIGHFLATS TAXI RANK. PICKING-UP AND DROPPING O		
ROAD PSO? INTO PS31 TO LELLA ROAD OR D168 SODO STORE OR D232 GOYINTABA KRALL EMASAMINI. PICKING AND DROPPING PASSENGERS ALONG THE ROUTE. RETURN TO XOXPO USING THE SAME ROUTE 12.5 2069U22069U00051095 - NCPO TO HLANGANANI FROM IXOPO TAXI RANK TURN RIGHT INTO P312 ROAD AFTER 1 KM TURN LEFT INTO P23-1 ROAD AND ALTERNATIVE ROAD TO HLANGANANI, PSO?, P114, D295. PICKING AND DROPPING OF PASSENGERS ALONG THE ROUTE. RETURN ROUTE TO IXOPO USING THE SAME ROUT. 12.6 22069U22069U00051096 - NCPO TO LUFAFA FROM IXOPO TAXI RANK TURN RIGHT INTO P23-1 ROAD AFTER 15KM TURN RIGHT INTO D44 ROAD AND ALTERNATIVE ROAD INTO LUFAFA A339 AADD A339 INTO LUFAFA PICKING AND DROPPING PASSENGERS ALONG THE ROUTE. RETURN TO IXOPO IS THE SAME ROUTE. 12.7 22069U22069U00051097 - NCPO TO MADZIKANE FROM IXOPO TAXI RANK TURN RIGHT INTO P312 ROAD AFTER 15KM TURN LEFT INTO P231 ROAD ABOUT 30KM ON THE P231 ROAD TURN LEFT INT P122 ROAD AND GKM INTO P46 ROAD TO P2-8 ROAD TURN LEFT INTO P251 ROAD BOUT 30KM ON THE P231 ROAD TURN LEFT INT NCPO USING THE SAME ROUTE AS FORWARD ROUTE. 12.8 22069U22069U00051098 - IXOPO TO MAHEHLE FROM IXOPO TAXI RANK TURN RIGHT INTO P312 ROAD AFTER 1KM TURN LEFT INTO P231 ROAD AND RETER ABOUT 30KM TURN LEFT INTO P231 ROAD AFTER ABOUT 30KM TURN LEFT INTO P231 ROAD AFTER ABOUT 8KM ON P122 TURN LEFT INTO D380 ROAD SKM TURN RIGHT INTO D724 ROAD TO MAHEHLE. PICKING ND DROPPING OF PASSENGERS ALONG THE ROUTE AS FORWARD ROUTE. 12.9 22069U22069U00051099 - IXOPO TO EMAZABEKWENI IXOPO TO BEMZABEKWENI TURN RIGHT INTO P312 ROAD AFTER 1KM TURN LEFT INTO D724 ROAD TO MAHEHLE. PICKING ND DROPPING OF PASSENGERS ALONG THE ROUTE. RETURN TO IXOPO USING THE SAME ROUTE. 12.10 22069U22069U00051099 - IXOPO TO EMAZABEKWENI IXOPO TO BEMZABEKWENI TURN RIGHT INTO P312 ROAD FIGH INTO D390 ROAD PICKING AND DROPPING PASSENGERS ALONG THE ROUTE. RETURN TO IXOPO USING THE SAME ROUTE. 12.11 22069U22069U00051099 - IXOPO TO SANDANEZWE FARM FROM IXOPO TAXI RANK TURN RIGHT INTO P312 ROAD TURN INTO P408 ROAD ABOUT 40KM TURN RIGHT INTO D308 AND SKM TURN RI	12.4	22069U22069U00051094 - IXOPO TO EMASAMINI		
FROM IXOPO TAXI RANK TURN RIGHT INTO P312 ROAD AFTER 1 KM TURN LEFT INTO P23–1 ROAD AND ALTERNATIVE ROAD TO HLANGANANI,P507,P114,D295. PICKING AND DROPPING OF PASSENGERS ALONG THE ROUTE. RETURN ROUTE TO IXOPO USING THE SAME ROUTE. 12.6 20698/220698/U00051096 - IXOPO TO LUFAFA FROM IXOPO TAXI RANK TURN RIGHT INTO P23–1 ROAD AFTER 15KM TURN RIGHT INTO D64 ROAD AND ALTERNATIVE ROAD INTO LUFAFA A339 A3391 AND A3390 INTO LUFAFA. PICKING AND DROPPING PASSENGERS ALONG THE ROUTE. RETURN TO IXOPO IS THE SAME ROUTE. 12.7 22069/220698/U0051097 - IXOPO TO MADZIKANE FROM IXOPO TAXI RANK TURN RIGHT INTO P312 ROAD AFTER 1KM TURN LEFT INTO P231 ROAD ABOUT 30KM ON THE P231 ROAD TURN LEFT INT P122 ROAD AND 6KM INTO P46 ROAD TO P63 ROAD TURN LEFT FROM P69 ROAD INTO CREIGHTON VILLAGE (PICKING AND DROPPING OF PASSENGERS), PROCEEDING INTO D441 ROAD TO MADZIKANE LOCATION. PICKING AND DROPPING PASSINGERS ALONG THE ROUTE. RETURN IXOPO USING THE SAME ROUTE AS FORWARD ROUTE. 12.8 20698/220698/U0051098 - IXOPO TO MAHEHLE FROM IXOPO TAXI RANK, TURN RIGHT INTO P312 ROAD AFTER 1KM TURN LEFT INTO P23?1 ROADAMD AFTER ABOUT 30KM TURN LEFT INTO P12 ROAD AFTER ABOUT 36KM ON P122 TURN LEFT INTO D380 ROAD SKM TURN RIGHT INTO D724 ROAD TO MAHEHLE. PICKING ND DROPPING OF PASSENGERS ALONG THE ROUTE. RETURN IXOPO USING THE SAME ROUTE. 12.9 22069/22069/U0051099 - IXOPO TO EMAZABEKWENI XXOPO TO EMAZABEKWENI TURN RIGHT INTO P312 ROAD FROM P 312 ROAD TURN RIGHT INTO D722 ROAD ABOUT 20KM TURN RIGHT INTO P112 ROAD ABOUT 86KM TURN RIGHT INTO P312 ROAD TURN RIGHT INTO P22 ROAD ABOUT 30KM TURN RIGHT INTO P312 ROAD TURN RIG		ROAD P507 INTO P531 TO HELLA ROAD OR D166 SODO STORE OR D232 GOY		
HLANGANANI, P507, P114, D295. PICKING AND DROPPING OF PASSENGERS ALONG THE ROUTE. RETURN ROUTE TO IXOPO USING THE SAME ROL 2008U22069U00051096 - IXOPO TO LUFAFA PROM IXOPO TAXI RANK TURN RIGHT INTO P23-1 ROAD AFTER 15KM TURN RIGHT INTO D64 ROAD AND ALTERNATIVE ROAD INTO LUFAFA A339 A3391 AND A3390 INTO LUFAFA. PICKING AND DROPPING PASSENGERS ALONG THE ROUTE. RETURN TO IXOPO IS THE SAME ROUTE. 22069U22069U00051097 - IXOPO TO MADZIKANE FROM IXOPO TAXI RANK TURN RIGHT INTO P312 ROAD AFTER 1KM TURN LEFT INTO P231 ROAD ABOUT 30KM ON THE P231 ROAD TURN LEFT INTO P232 ROAD AND 6KM INTO P48 ROAD TURN LEFT INTO P312 ROAD AND BKM INTO P48 ROAD TURN LEFT INTO P312 ROAD AND BKM INTO P48 ROAD TURN LEFT INTO P312 ROAD AND BKM INTO P48 ROAD TURN LEFT INTO P312 ROAD AND RIGHT INTO P48 ROAD TURN LEFT INTO P312 ROAD AND RIGHT INTO P48 ROAD TURN LEFT INTO P312 ROAD AND RIGHT INTO P48 ROAD TURN LEFT INTO P312 ROAD AND RIGHT INTO P48 ROAD TURN LEFT INTO P312 ROAD AFTER ABOUT 30KM TURN RIGHT INTO P312 ROAD ABOUT X0KM TURN RIGHT INTO P312 ROAD FROM P 312 ROAD TURN RIGHT INTO P322 ROAD ABOUT 30KM TURN RIGHT INTO P312 ROAD FROM P 312 ROAD TURN RIGHT INTO P322 ROAD ABOUT 30KM TURN RIGHT INTO P312 ROAD FROM P 312 ROAD TURN RIGHT INTO P322 ROAD TURN RIGHT INTO P323 ROAD TURN RIGHT INTO P324 ROAD ABOUT 30KM TURN RIGHT INTO P322 ROAD TURN INTO P334 ROAD ABOUT 30KM TURN RIGHT INTO P332 ROAD TURN INTO P334 ROAD ABOUT 30KM TURN RIGHT INTO P332 ROAD TURN INTO P334 ROAD ABOUT 30KM TURN RIGHT INTO P332 ROAD TURN INTO P334 ROAD ABOUT 30KM TURN RIGHT INTO P332 ROAD TURN INTO P334 ROAD ABOUT 30K	12.5	22069U22069U00051095 - IXOPO TO HLANGANANI		
FROM IXOPO TAXI RANK TURN RIGHT INTO P23–1 ROAD AFTER 15KM TURN RIGHT INTO D64 ROAD AND ALTERNATIVE ROAD INTO LUFAFA A339 A3391 AND A3390 INTO LUFAFA. PICKING AND DROPPING PASSENGERS ALONG THE ROUTE. RETURN TO IXOPO IS THE SAME ROUTE. 12.7 22069U22069U00051097 - IXOPO TO MADZIKANE FROM IXOPO TAXI RANK TURN RIGHT INTO P312 ROAD AFTER 1KM TURN LEFT INTO P231 ROAD ABOUT 30KM ON THE P231 ROAD TURN LEFT INTO P232 ROAD AND 6KM INTO D46 ROAD TO R9.3 ROAD TURN LEFT ROM P89 ROAD INTO CREIGHTON VILLAGE (PICKING AND DROPPING OF PASSENGERS), PROCEEDING INTO D141 ROAD TO MADZIKANE LOCATION. PICKING AND DROPPING PASSINGERS ALONG THE ROUTE. RETURN IXOPO USING THE SAME ROUTE AS FORWARD ROUTE. 12.8 22069U22069U00051098 - IXOPO TO MAHEHLE FROM IXOPO TAXI RANK, TURN RIGHT INTO P312 ROAD AFTER 1KM TURN LEFT INTO P23?1 ROADAMD AFTER ABOUT 30KM TURN LEFT INTO P12 ROAD AFTER ABOUT 30KM TURN LEFT INTO P13 ROAD AFTER ABOUT 30KM TURN LEFT INTO P12 ROAD AFTER ABOUT 30KM TURN LEFT INTO P12 ROAD AFTER ABOUT 30KM TURN LEFT INTO P12 ROAD AFTER ABOUT 30KM TURN RIGHT INTO P12 PASSENGERS ALONG THE ROUTE. RETURN TO IXOPO USING THE SAME ROUTE. 12.9 22069U22069U00051099 - IXOPO TO EMAZABEKWENI IXOPO TO EMAZABEKWENI TURN RIGHT INTO P312 ROAD FROM P 312 ROAD TURN RIGHT INTO P222 ROAD ABOUT 20KM TURN RIGHT INTO P112 ROAD ABOUT 30KM TURN RIGHT INTO A3396 ROAD OR LEFT INTO D360 ROAD. PICKING AND DROPPING PASSENGERS ALONG THE ROUTE. RETURN INTO P312 ROAD TURN RIGHT INTO P222 ROAD ABOUT 30KM TURN RIGHT INTO P312 ROAD TURN INTO P408 ROAD ABOUT 30KM TURN RIGHT AND PROCEED ABOUT 10KM AND TURN LEFT INTO P112 ROAD, PROCEED ABOUT 10KM AND TURN LEFT INTO P112 ROAD, PROCEED ABOUT 10KM AND TURN LEFT INTO P112 ROAD, PROCEED ABOUT 10KM AND TURN LEFT INTO P112 ROAD, PROCEED ABOUT 10KM AND TURN LEFT INTO P112 ROAD, PROCEED ABOUT 10KM AND TURN RIGHT INTO P312 ROAD PROCEED ABOUT 10KM AND TURN RIGHT INTO P312 ROAD PROCEED ABOUT 10KM AND TURN RIGHT INTO P312 ROAD PROCEED ABOUT 10KM AND TURN RIGHT INTO P312 ROAD PROCEED ABOUT 40KM TURN RIGHT INTO D308 AND 5KM TURN RIGH				
12.7 22069U22069U00051097 - IXOPO TO MADZIKANE FROM IXOPO TAXI RANK TURN RIGHT INTO P312 ROAD AFTER 1KM TURN LEFT INTO P231 ROAD ABOUT 30KM ON THE P231 ROAD TURN LEFT INTO P232 ROAD AND 8KM INTO P48 ROAD TO P8.3 ROAD TURN LEFT ROM P88 ROAD INTO CREIGHTON VILLAGE (PICKING AND DROPPING OF PASSENGERS), PROCEEDING INTO D141 ROAD TO MADZIKANE LOCATION, PICKING AND DROPPING AND DROPPING OF PASSENGERS), PROCEEDING INTO D141 ROAD TO MADZIKANE LOCATION, PICKING AND DROPPING PASSINGERS ALONG THE ROUTE. RETURN IXOPO USING THE SAME ROUTE AS FORWARD ROUTE. 12.8 22069U22069U00051098 - IXOPO TO MAHEHLE FROM IXOPO TAXI RANK, TURN RIGHT INTO P312 ROAD AFTER 1KM TURN LEFT INTO P2321 ROADAMD AFTER ABOUT 30KM TURN LEFT INTO P12 ROAD AFTER ABOUT SKM ON P122 TURN LEFT INTO D380 ROAD 3KM TURN RIGHT INTO D224 ROAD TO MAHEHLE. PICKING ND DROPPING OF PASSENGERS ALONG THE ROUTE. RETURN TO IXOPO USING THE SAME ROUTE. 12.9 22069U22069U00051099 - IXOPO TO EMAZABEKWENI IXOPO TO EMAZABEKWENI TURN RIGHT INTO P312 ROAD FROM P 312 ROAD TURN RIGHT INTO P222 ROAD ABOUT 20KM TURN RIGHT INTO P112 ROAD ABOUT 30KM TURN RIGHT INTO P312 ROAD ROAD TURN RIGHT INTO P312 ROAD TURN RIGHT INTO P310 AND D309 ROAD TO NOKWEJA. PICKING AND DROPPING PASSENGERS ALONG THE ROUTE. RETURN TO IXOPO USING THE SAME ROUTE. 12.11 22069U22069U00051102 - IXOPO TO SANDANEZWE FARM FROM IXOPO TAXI RANK TURN RIGHT INTO P312 ROAD AND TURN LEFT INTO D330 AND D809 ROAD TO NOKWEJA. PICKING AND DROPPING PASSENGERS ALONG THE ROUTE. RETURN TO IXOPO USING THE SAME ROUTE. 12.12 22069U2206A010051101 - IXOPO TO RICHMOND FROM TH	12.6	22069U22069U00051096 - IXOPO TO LUFAFA		
FROM IXOPO TAXI RANK TURN RIGHT INTO P312 ROAD AFTER 1KM TURN LEFT INTO P231 ROAD ABOUT 30KM ON THE P231 ROAD TURN LEFT INTO P22 ROAD AND 8KM INTO P48 ROAD TO P8-3 ROAD TURN LEFT FROM P89 ROAD INTO CREIGHTON YILLAGE (PICKING AND DROPPING OF PASSENGERS), PROCEEDING INTO D418 ROAD TO MADJIKANE LOCATION. PICKING AND DROPPING PASSNGERS ALONG THE ROUTE. RETURN IXOPO USING THE SAME ROUTE AS FORWARD ROUTE. 12.8 12.8 12.8 12.8 12.8 12.8 12.8 12.9				
P122 ROAD AND 8KM INTO P46 ROAD TO P8-3 ROAD TURN LEFT FROM P89 ROAD INTO CREIGHTON VILLAGE (PICKING AND DROPPING OF PASSENGERS), PROCEEDING INTO D418 ROAD TO MADZIKANE LOCATION. PICKING AND DROPPING PASSNGERS ALONG THE ROUTE. RETURN IXOPO USING THE SAME ROUTE AS FORWARD ROUTE. 12.8 22069U22069U00051098 - IXOPO TO MAHEHLE FROM IXOPO TAXI RANK, TURN RIGHT INTO P312 ROAD AFTER 1KM TURN LEFT INTO P23?1 ROADAMD AFTER ABOUT 30KM TURN LEFT INTO P12 ROAD AFTER ABOUT 30KM TURN LEFT INTO P12 ROAD AFTER ABOUT 50KM ON P122 TURN LEFT INTO D380 ROAD 36KM TURN RIGHT INTO D724 ROAD TO MAHEHLE. PICKING ND DROPPING OF PASSENGERS ALONG THE ROUTE. RETURN TO IXOPO USING THE SAME ROUTE. 12.9 22069U22069U00051099 - IXOPO TO EMAZABEKWENI IXOPO TO EMAZABEKWENI TURN RIGHT INTO P312 ROAD FROM P 312 ROAD TURN RIGHT INTO P222 ROAD ABOUT 20KM TURN RIGHT INTO P112 ROAD ABOUT 8 KM TURN RIGHT INTO A2350 ROAD OR LEFT INTO D960 ROAD. PICKING AND DROPPING PASSENGERS ALONG THE ROUTE. RETURN IXOPO USING THE SAME ROUTE. 12.10 22069U22069U00051100 - IXOPO TO NOKWEJA FROM IXOPO TAXI RANK TURN LEFT INTO P312 ROAD TURN INTO P408 ROAD ABOUT 3 KM TO THE P5 ROAD TURN RIGHT AND PROCEED ABOUT 10KM AND TURN LEFT INTO P112 ROAD, PROCEED ABOUT 10KM AND TURN LEFT INTO D310 AND D309 ROAD TO NOKWEJA. PICKING AND DROP PASSENGERS ALONG THE ROUTE. RETURN TO IXOPO USING THE SAME ROUTE. 12.11 22069U22069U00051102 - IXOPO TO SANDANEZWE FARM FROM IXOPO TAXI RANK, TURN RIGHT INTO P312 ROAD AND TURN LEFT INTO P23-1 ROAD ABOUT 40KM TURN RIGHT INTO D308 AND 5KM TURN INTO D818 TO SANDANEZWE FARM. NO PICKING AND DROPPING PASSENGERS ALONG THE ROUTE. RETURN TO IXOPO USING THE SAME ROUTE. 12.12 22069U22060100051107 - IXOPO TO SANDANEZWE FARM FROM IXOPO TAXI RANK TURN RIGHT INTO P312 ROAD AND TURN LEFT INTO R56 CROSSING UMKOMAAS RIVER BRIDGE INTO RICHMOND AND PROCEED TO SHEPTONE STREET AND NELSON STREET TAXI RANKS. NO PICKING AND DROPPING PASSENGERS ALONG THE ROUTE. RETURN TO ROAD LEFT INTO MARKET STREET, PASS BEREA RAILWAY STA LEFT INTO WEST STREET, LEFT INTO P312 ROAD	12.7	22069U22069U00051097 - IXOPO TO MADZIKANE		
FROM IXOPO TAXI RANK, TURN RIGHT INTO P312 ROAD AFTER 1KM TURN LEFT INTO P23?1 ROADAMD AFTER ABOUT 30KM TURN LEFT INTO P12 ROAD AFTER ABOUT 8KM ON P122 TURN LEFT INTO D380 ROAD 3KM TURN RIGHT INTO D724 ROAD TO MAHEHLE. PICKING ND DROPPING OF PASSENGERS ALONG THE ROUTE. RETURN TO IXOPO USING THE SAME ROUTE. 12.9 12.9 12.9 12.9 12.9 12.9 12.9 12.9 12.9 12.9 12.9 12.0 12.		P122 ROAD AND 6KM INTO P46 ROAD TO P8-3 ROAD TURN LEFT FROM P89 F PASSENGERS), PROCEEDING INTO D141 ROAD TO MADZIKANE LOCATION. F	ROAD IN	TO CREIGHTON VILLAGE (PICKING AND DROPPING OF
PASSENGERS ALONG THE ROUTE. RETURN TO IXOPO USING THE SAME ROUTE. 12.9	12.8	22069U22069U00051098 - IXOPO TO MAHEHLE		
IXOPO TO EMAZABEKWENI TURN RIGHT INTO P312 ROAD FROM P 312 ROAD TURN RIGHT INTO P222 ROAD ABOUT 20KM TURN RIGHT INTO P112 ROAD ABOUT 8KM TURN RIGHT INTO A2350 ROAD OR LEFT INTO D960 ROAD.PICKING AND DROPPING PASSENGERS ALONG THE ROUTE. RETURN IXOPO USING THE SAME ROUTE. 12.10 22069U22069U00051100 - IXOPO TO NOKWEJA FROM IXOPO TAXI RANK TURN LEFT INTO P312 ROAD TURN INTO P408 ROAD ABOUT 3KM TO THE P5 ROAD TURN RIGHT AND PROCEED ABOUT 10KM AND TURN LEFT INTO D310 AND D309 ROAD TO NOKWEJA. PICKING AND DROP PASSENGERS ALONG THE ROUTE. RETURN TO IXOPO USING THE SAME ROUTE. 12.11 22069U22069U000051102 - IXOPO TO SANDANEZWE FARM FROM IXOPO TAXI RANK, TURN RIGHT INTO P312 ROAD AND TURN LEFT INTO P23-1 ROAD ABOUT 40KM TURN RIGHT INTO D308 AND 5KM TURN INTO D818 TO SANDANEZWE FARM. NO PICKING AND DROPPING PASSENGERS ALONG THE ROUTE. RETURN TO IXOPO USING THE SAME ROUT 12.12 22069U2206A010051101 - IXOPO TO RICHMOND FROM IXOPO TAXI RANK TURN RIGHT INTO P312 AFTER 1KM TURN LEFT INTO R56 CROSSING UMKOMAAS RIVER BRIDGE INTO RICHMOND AND PROCEED TO SHEPTONE STREET AND NELSON STREET TAXI RANKS. NO PICKING AND DROPPING PASSENGERS ALONG THE ROUTE. RETURN IXOPO USING THE ROUTE. RETURN IXOPO USING THE SAME ROUTE. 12.13 22069U2206LS10051133 - IXOPO TAXI RANK TO DURBAN. FROM IXOPO RANK, TURN RIGHT INTO P312 ROAD, TURN TO LEFT P5-2 ROAD (R 56) CROSSING UMKOMAAS RIVER BRIDGE; PASS RICHMOND, THORNYILLE INTO DURBAN ROAD, INTO N3, PASS TOLLGATE, INTO OLD DUTCH ROAD, LEFT INTO MARKET STREET, PASS BEREA RAILWAY STA LEFT INTO WEST STREET, LEFT INTO BROOK STREET RANK 68B. OFFLOAD LOAD AND RETURN ALONG FORWARD ROUTE IN REVERSE. 12.14 22069U3202D410051093 - IXOPO TO UMZIMKULU FROM IXOPO TAXI RANK TURN THE LEFT INTO P312 ROAD AFTER 2KM TURN INTO P408 ROAD AND TURN RIGHT INTO P5-1 ROAD AND PROCEEL TUN LEFT INTO UMZIMKULU TAXI RANK. PICKING AND DROPPING OF PASSENGERS ALONG THE ROUTE. RETURN ROUTE TO IXOPO USING THE TUN LEFT INTO UMZIMKULU TAXI RANK. PICKING AND DROPPING OF PASSENGERS ALONG THE ROUTE. RETURN ROUTE TO IXOPO USING THE S		ROAD AFTER ABOUT 8KM ON P122 TURN LEFT INTO D380 ROAD 3KM TURN I	RIGHT IN	D P23?1 ROADAMD AFTER ABOUT 30KM TURN LEFT INTO P122 ITO D724 ROAD TO MAHEHLE. PICKING ND DROPPING OF
12.10 12.11 12.12 12.12 12.12 12.13 12.13 12.13 12.14 12.14 12.16 12.18 12.18 12.19 12.19 12.10 12.11 12.11 12.12 12.12 12.13 12.13 12.14 12.13 12.14 12.15 12.16 12.16 12.17 12.18 12.18 12.19 12.19 12.19 12.10 12.11 12.12 12.10 12.11 12.12 12.12 12.13 12.13 12.14 12.13 12.14 12.14 12.16 12.18 12.18 12.18 12.19 12.19 12.19 12.10 12.11 12.11 12.11 12.12 12.13 12.14 12.13 12.14 12.15 12.16 12.16 12.16 12.17 12.18 12.18 12.18 12.19 12.19 12.19 12.10 12.11 12.11 12.11 12.12 12.13 12.14 12.14 12.15 12.16 12.16 12.16 12.17 12.18 12.18 12.18 12.19 12.19 12.19 12.19 12.19 12.10 12.11 12.11 12.11 12.12 12.13 12.14 12.14 12.15 12.16 12.16 12.16 12.17 12.18 12.18 12.18 12.19 12.19 12.19 12.19 12.19 12.19 12.19 12.10 12.10 12.11 12.11 12.12 12.12 12.13 12.14 12.14 12.15 12.16 12.16 12.16 12.17 12.18 12.18 12.18 12.19	12.9	22069U22069U00051099 - IXOPO TO EMAZABEKWENI		
FROM IXOPO TAXI RANK TURN LEFT INTO P312 ROAD TURN INTO P408 ROAD ABOUT 3KM TO THE P5 ROAD TURN RIGHT AND PROCEED ABOUT 10KM AND TURN LEFT INTO D310 AND D309 ROAD TO NOKWEJA. PICKING AND DROP PASSENGERS ALONG THE ROUTE. RETURN TO IXOPO USING THE SAME ROUTE. 12.11 22069U22069U00051102 - IXOPO TO SANDANEZWE FARM FROM IXOPO TAXI RANK, TURN RIGHT INTO P312 ROAD AND TURN LEFT INTO P23-1 ROAD ABOUT 40KM TURN RIGHT INTO D308 AND 5KM TURN INTO D818 TO SANDANEZWE FARM. NO PICKING AND DROPPING PASSENGERS ALONG THE ROUTE. RETURN TO IXOPO USING THE SAME ROUT 12.12 22069U2206A010051101 - IXOPO TO RICHMOND FROM IXOPO TAXI RANK TURN RIGHT INTO P312 AFTER 1KM TURN LEFT INTO R56 CROSSING UMKOMAAS RIVER BRIDGE INTO RICHMOND AND PROCEED TO SHEPTONE STREET AND NELSON STREET TAXI RANKS. NO PICKING AND DROPPING PASSENGERS ALONG THE ROUTE. RETURN IXOPO USING THE SAME ROUTE. 12.13 22069U2206LS10051133 - IXOPO TAXI RANK TO DURBAN. FROM IXOPO RANK, TURN RIGHT INTO P312 ROAD, TURN TO LEFT P5-2 ROAD (R 56) CROSSING UMKOMAAS RIVER BRIDGE; PASS RICHMOND, THORNVILLE INTO DURBAN ROAD, INTO N3, PASS TOLLGATE, INTO OLD DUTCH ROAD, LEFT INTO MARKET STREET, PASS BEREA RAILWAY STA LEFT INTO WEST STREET, LEFT INTO BROOK STREET RANK 68B. OFFLOAD LOAD AND RETURN ALONG FORWARD ROUTE IN REVERSE. 12.14 22069U3202D410051093 - IXOPO TO UMZIMKULU FROM IXOPO TAXI RANK TURN THE LEFT INTO P312 ROAD AFTER 2KM TURN INTO P408 ROAD AND TURN RIGHT INTO P5-1 ROAD AND PROCEEL TUN LEFT INTO UMZIMKULU TAXI RANK. PICKING AND DROPPING OF PASSENGERS ALONG THE ROUTE. RETURN ROUTE TO IXOPO USING THE STANK FILMS AND DROPPING OF PASSENGERS ALONG THE ROUTE. RETURN ROUTE TO IXOPO USING THE STANK FILMS AND DROPPING OF PASSENGERS ALONG THE ROUTE. RETURN ROUTE TO IXOPO USING THE STANK FILMS AND DROPPING OF PASSENGERS ALONG THE ROUTE. RETURN ROUTE TO IXOPO USING THE STANK FILMS AND PROCEED.		ROAD ABOUT 8KM TURN RIGHT INTO A2350 ROAD OR LEFT INTO D960 ROAD		
10KM AND TURN LEFT INTO P112 ROAD, PROCEED ABOUT 10KM AND TURN LEFT INTO D310 AND D309 ROAD TO NOKWEJA. PICKING AND DROP PASSENGERS ALONG THE ROUTE. RETURN TO IXOPO USING THE SAME ROUTE. 12.11 22069U22069U00051102 - IXOPO TO SANDANEZWE FARM FROM IXOPO TAXI RANK, TURN RIGHT INTO P312 ROAD AND TURN LEFT INTO P23-1 ROAD ABOUT 40KM TURN RIGHT INTO D308 AND 5KM TURN INTO D818 TO SANDANEZWE FARM. NO PICKING AND DROPPING PASSENGERS ALONG THE ROUTE. RETURN TO IXOPO USING THE SAME ROUT 12.12 22069U2206A010051101 - IXOPO TO RICHMOND FROM IXOPO TAXI RANK TURN RIGHT INTO P312 AFTER 1KM TURN LEFT INTO R56 CROSSING UMKOMAAS RIVER BRIDGE INTO RICHMOND AND PROCEED TO SHEPTONE STREET AND NELSON STREET TAXI RANKS. NO PICKING AND DROPPING PASSENGERS ALONG THE ROUTE. RETURN IXOPO USING THE SAME ROUTE. 12.13 22069U2206LS10051133 - IXOPO TAXI RANK TO DURBAN. FROM IXOPO RANK, TURN RIGHT INTO P312 ROAD, TURN TO LEFT P5-2 ROAD (R 56) CROSSING UMKOMAAS RIVER BRIDGE; PASS RICHMOND, THORNVILLE INTO DURBAN ROAD, INTO N3, PASS TOLLGATE, INTO OLD DUTCH ROAD, LEFT INTO MARKET STREET, PASS BEREA RAILWAY STA LEFT INTO WEST STREET, LEFT INTO BROOK STREET RANK 68B. OFFLOAD LOAD AND RETURN ALONG FORWARD ROUTE IN REVERSE. 12.14 22069U3202D410051093 - IXOPO TO UMZIMKULU FROM IXOPO TAXI RANK TURN THE LEFT INTO P312 ROAD AFTER 2KM TURN INTO P408 ROAD AND TURN RIGHT INTO P5-1 ROAD AND PROCEED TUN LEFT INTO UMZIMKULU TAXI RANK. PICKING AND DROPPING OF PASSENGERS ALONG THE ROUTE. RETURN ROUTE TO IXOPO USING THE STANK OF PASSENGERS ALONG THE ROUTE. RETURN ROUTE TO IXOPO USING THE STANK OF PASSENGERS ALONG THE ROUTE. RETURN ROUTE TO IXOPO USING THE STANK OF PASSENGERS ALONG THE ROUTE. RETURN ROUTE TO IXOPO USING THE STANK OF PASSENGERS ALONG THE ROUTE. RETURN ROUTE TO IXOPO USING THE STANK OF PASSENGERS ALONG THE ROUTE. RETURN ROUTE TO IXOPO USING THE STANK OF PASSENGERS ALONG THE ROUTE. RETURN ROUTE TO IXOPO USING THE STANK OF PASSENGERS ALONG THE ROUTE.	12.10	22069U22069U00051100 - IXOPO TO NOKWEJA		
FROM IXOPO TAXI RANK, TURN RIGHT INTO P312 ROAD AND TURN LEFT INTO P23-1 ROAD ABOUT 40KM TURN RIGHT INTO D308 AND 5KM TURN INTO D818 TO SANDANEZWE FARM. NO PICKING AND DROPPING PASSENGERS ALONG THE ROUTE. RETURN TO IXOPO USING THE SAME ROUT 22069U2206A010051101 - IXOPO TO RICHMOND FROM IXOPO TAXI RANK TURN RIGHT INTO P312 AFTER 1KM TURN LEFT INTO R56 CROSSING UMKOMAAS RIVER BRIDGE INTO RICHMOND AND PROCEED TO SHEPTONE STREET AND NELSON STREET TAXI RANKS. NO PICKING AND DROPPING PASSENGERS ALONG THE ROUTE. RETURN IXOPO USING THE SAME ROUTE. 12.13 22069U2206LS10051133 - IXOPO TAXI RANK TO DURBAN. FROM IXOPO RANK, TURN RIGHT INTO P312 ROAD, TURN TO LEFT P5-2 ROAD (R 56) CROSSING UMKOMAAS RIVER BRIDGE; PASS RICHMOND, THORNVILLE INTO DURBAN ROAD, INTO N3, PASS TOLLGATE, INTO OLD DUTCH ROAD, LEFT INTO MARKET STREET, PASS BEREA RAILWAY STALEFT INTO WEST STREET, LEFT INTO BROOK STREET RANK 68B. OFFLOAD LOAD AND RETURN ALONG FORWARD ROUTE IN REVERSE. 12.14 22069U3202D410051093 - IXOPO TO UMZIMKULU FROM IXOPO TAXI RANK TURN THE LEFT INTO P312 ROAD AFTER 2KM TURN INTO P408 ROAD AND TURN RIGHT INTO P5-1 ROAD AND PROCEED TUN LEFT INTO UMZIMKULU TAXI RANK. PICKING AND DROPPING OF PASSENGERS ALONG THE ROUTE. RETURN ROUTE TO IXOPO USING THE STANK OF PASSENGERS ALONG THE ROUTE. RETURN ROUTE TO IXOPO USING THE STANK OF PASSENGERS ALONG THE ROUTE. RETURN ROUTE TO IXOPO USING THE STANK OF PASSENGERS ALONG THE ROUTE. RETURN ROUTE TO IXOPO USING THE STANK OF PASSENGERS ALONG THE ROUTE. RETURN ROUTE TO IXOPO USING THE STANK OF PASSENGERS ALONG THE ROUTE. RETURN ROUTE TO IXOPO USING THE STANK OF PASSENGERS ALONG THE ROUTE. RETURN ROUTE TO IXOPO USING THE STANK OF PASSENGERS ALONG THE ROUTE. RETURN ROUTE TO IXOPO USING THE STANK OF PASSENGERS ALONG THE ROUTE. RETURN ROUTE TO IXOPO USING THE STANK OF PASSENGERS ALONG THE ROUTE. RETURN ROUTE TO IXOPO USING THE STANK OF PASSENGERS ALONG THE ROUTE.		10KM AND TURN LEFT INTO P112 ROAD, PROCEED ABOUT 10KM AND TURN	LEFT IN	
INTO D818 TO SANDANEZWE FARM. NO PICKING AND DROPPING PASSENGERS ALONG THE ROUTE. RETURN TO IXOPO USING THE SAME ROUT 22069U2206A010051101 - IXOPO TO RICHMOND FROM IXOPO TAXI RANK TURN RIGHT INTO P312 AFTER 1KM TURN LEFT INTO R56 CROSSING UMKOMAAS RIVER BRIDGE INTO RICHMOND AND PROCEED TO SHEPTONE STREET AND NELSON STREET TAXI RANKS. NO PICKING AND DROPPING PASSENGERS ALONG THE ROUTE. RETURN IXOPO USING THE SAME ROUTE. 22069U2206LS10051133 - IXOPO TAXI RANK TO DURBAN. FROM IXOPO RANK, TURN RIGHT INTO P312 ROAD, TURN TO LEFT P5-2 ROAD (R 56) CROSSING UMKOMAAS RIVER BRIDGE; PASS RICHMOND, THORNVILLE INTO DURBAN ROAD, INTO N3, PASS TOLLGATE, INTO OLD DUTCH ROAD, LEFT INTO MARKET STREET, PASS BEREA RAILWAY STALEFT INTO WEST STREET, LEFT INTO BROOK STREET RANK 68B. OFFLOAD LOAD AND RETURN ALONG FORWARD ROUTE IN REVERSE. 12.14 22069U3202D410051093 - IXOPO TO UMZIMKULU FROM IXOPO TAXI RANK TURN THE LEFT INTO P312 ROAD AFTER 2KM TURN INTO P408 ROAD AND TURN RIGHT INTO P5-1 ROAD AND PROCEEL TUN LEFT INTO UMZIMKULU TAXI RANK. PICKING AND DROPPING OF PASSENGERS ALONG THE ROUTE. RETURN ROUTE TO IXOPO USING THE STORM TO IXOPO USING THE ST	12.11	22069U22069U00051102 - IXOPO TO SANDANEZWE FARM		
FROM IXOPO TAXI RANK TURN RIGHT INTO P312 AFTER 1KM TURN LEFT INTO R56 CROSSING UMKOMAAS RIVER BRIDGE INTO RICHMOND AND PROCEED TO SHEPTONE STREET AND NELSON STREET TAXI RANKS. NO PICKING AND DROPPING PASSENGERS ALONG THE ROUTE. RETURN IXOPO USING THE SAME ROUTE. 12.13 22069U2206LS10051133 - IXOPO TAXI RANK TO DURBAN. FROM IXOPO RANK, TURN RIGHT INTO P312 ROAD, TURN TO LEFT P5-2 ROAD (R 56) CROSSING UMKOMAAS RIVER BRIDGE; PASS RICHMOND, THORNVILLE INTO DURBAN ROAD, INTO N3, PASS TOLLGATE, INTO OLD DUTCH ROAD, LEFT INTO MARKET STREET, PASS BEREA RAILWAY STALEFT INTO WEST STREET, LEFT INTO BROOK STREET RANK 68B. OFFLOAD LOAD AND RETURN ALONG FORWARD ROUTE IN REVERSE. 12.14 22069U3202D410051093 - IXOPO TO UMZIMKULU FROM IXOPO TAXI RANK TURN THE LEFT INTO P312 ROAD AFTER 2KM TURN INTO P408 ROAD AND TURN RIGHT INTO P5-1 ROAD AND PROCEEL TUN LEFT INTO UMZIMKULU TAXI RANK. PICKING AND DROPPING OF PASSENGERS ALONG THE ROUTE. RETURN ROUTE TO IXOPO USING THE STANK OF THE ROUTE.				
FROM IXOPO RANK, TURN RIGHT INTO P312 ROAD, TURN TO LEFT P5-2 ROAD (R 56) CROSSING UMKOMAAS RIVER BRIDGE; PASS RICHMOND, THORNVILLE INTO DURBAN ROAD, INTO N3, PASS TOLLGATE, INTO OLD DUTCH ROAD, LEFT INTO MARKET STREET, PASS BEREA RAILWAY STALEFT INTO WEST STREET, LEFT INTO BROOK STREET RANK 68B. OFFLOAD LOAD AND RETURN ALONG FORWARD ROUTE IN REVERSE. 12.14 22069U3202D410051093 - IXOPO TO UMZIMKULU FROM IXOPO TAXI RANK TURN THE LEFT INTO P312 ROAD AFTER 2KM TURN INTO P408 ROAD AND TURN RIGHT INTO P5-1 ROAD AND PROCEEL TUN LEFT INTO UMZIMKULU TAXI RANK. PICKING AND DROPPING OF PASSENGERS ALONG THE ROUTE. RETURN ROUTE TO IXOPO USING THE STANK TO THE STANK TO THE STANK TO THE STANK TO THE STANK TURN ROUTE TO IXOPO USING THE STANK ROUTE TO IXOPO USING THE STANK TURN ROUTE TO IXOPO USING THE STANK ROUTE TO IXOPO USING THE STANK ROUTE TO IXOPO USING	12.12	FROM IXOPO TAXI RANK TURN RIGHT INTO P312 AFTER 1KM TURN LEFT INT PROCEED TO SHEPTONE STREET AND NELSON STREET TAXI RANKS. NO PI		
THORNVILLE INTO DURBAN ROAD, INTO N3, PASS TOLLGATE, INTO OLD DUTCH ROAD, LEFT INTO MARKET STREET, PASS BEREA RAILWAY STALEFT INTO WEST STREET, LEFT INTO BROOK STREET RANK 68B. OFFLOAD LOAD AND RETURN ALONG FORWARD ROUTE IN REVERSE. 12.14 22069U3202D410051093 - IXOPO TO UMZIMKULU FROM IXOPO TAXI RANK TURN THE LEFT INTO P312 ROAD AFTER 2KM TURN INTO P408 ROAD AND TURN RIGHT INTO P5–1 ROAD AND PROCEEL TUN LEFT INTO UMZIMKULU TAXI RANK. PICKING AND DROPPING OF PASSENGERS ALONG THE ROUTE. RETURN ROUTE TO IXOPO USING THE	12.13	22069U2206LS10051133 - IXOPO TAXI RANK TO DURBAN.		
FROM IXOPO TAXI RANK TURN THE LEFT INTO P312 ROAD AFTER 2KM TURN INTO P408 ROAD AND TURN RIGHT INTO P5-1 ROAD AND PROCEEL TUN LEFT INTO UMZIMKULU TAXI RANK. PICKING AND DROPPING OF PASSENGERS ALONG THE ROUTE. RETURN ROUTE TO IXOPO USING THE		THORNVILLE INTO DURBAN ROAD, INTO N3, PASS TOLLGATE, INTO OLD DU	TCH ROA	AD, LEFT INTO MARKET STREET, PASS BEREA RAILWAY STATION,
TUN LEFT INTO UMZIMKULU TAXI RANK. PICKING AND DROPPING OF PASSENGERS ALONG THE ROUTE. RETURN ROUTE TO IXOPO USING THE	12.14	22069U3202D410051093 - IXOPO TO UMZIMKULU		
ROUTE				



LGKZNG33-2022-NOV

1)	Application Number: APP0146924	2)	Gazette Number: LGKZNG33-2022-NOV
3)	Applicant: NV MADONDA ID NO. 6706120294083 Association: IXOPO & DISTRICT TAXI ASSOCIATION	4)	Applicant Address: P O BOX 836 IXOPO
5)	Existing Licence Holder: NOT APPLICABLE ID NO. NOT APPLICABLE	6)	3276 Existing Licence Holder Address: NOT APPLICABLE
7)	Type of application: NEW OPERATING LICENCE	8)	Operating Licence Number: NOTAVAILABLE
9)	Vehicle Type: MINIBUS	10)	1 X 13 (SEATED) + 0 (STANDING)
11)	Region: HARRY GWALA		
12.1	22069U22068T10051090 - IXOPO TO PIETERMARITZBURG FROM IXOPO RANK, TURN RIGHT INTO P312 ROAD, TURN TO LEFT P5-2 ROARICHMOND, THORNVILLE INTO ALEXANDER ROAD, PIETERMARITZBURG TUTURN RIGHT INTO LANGALIBALELE (LONGMARKET) STREET, TURN LEFT INTAXI RANK AND RETURN TO IXOPO USING THE SAME ROUTE.	RN LEFT	DURBAN ROAD - CHIEF ALBERT LUTHULI (COMMERCIAL) STREET,
12.2	22069U22069U00051091 - IXOPO TO BLAZIUS STORE		
	FROM IXOPO TAXI RANK, TURN RIGHT INTO P 312, TURN LEFT TO P23–1 PA DROPPING OF PASSENGERS AND RETURN TO IXOPO TAXI RANK USING TH		
12.3	22069U22069U00051092 - IXOPO TO HIGHFLATS		
	FROM IXOPO TAXI RANK TURN RIGHT INTO P312 ROAD, AFTER 2KM TURN F TURN LEFT INTO THE HIGHFLATS TAXI RANK. PICKING-UP AND DROPPING O SAME ROUTE AS THE FORWARD ROUTE.		
12.4	22069U22069U00051094 - IXOPO TO EMASAMINI		
	FROM IXOPO TAXI RANK RIGHT INTO P312 ROAD 1KM TURN LEFT INTO P23- ROAD P507 INTO P531 TO HELLA ROAD OR D166 SODO STORE OR D232 GO ALONG THE ROUTE. RETURN TO IXOPO USING THE SAME ROUTE		
12.5	22069U22069U00051095 - IXOPO TO HLANGANANI		
	FROM IXOPO TAXI RANK TURN RIGHT INTO P312 ROAD AFTER 1 KM TURN L HLANGANANI,P507,P114,D295. PICKING AND DROPPING OF PASSENGERS A		
12.6	22069U22069U00051096 - IXOPO TO LUFAFA		
	FROM IXOPO TAXI RANK TURN RIGHT INTO P23-1 ROAD AFTER 15KM TURN A3391 AND A3390 INTO LUFAFA. PICKING AND DROPPING PASSENGERS ALC		
12.7	22069U22069U00051097 - IXOPO TO MADZIKANE		
	FROM IXOPO TAXI RANK TURN RIGHT INTO P312 ROAD AFTER 1KM TURN LI P122 ROAD AND 6KM INTO P46 ROAD TO P8-3 ROAD TURN LEFT FROM P89 PASSENGERS), PROCEEDING INTO D141 ROAD TO MADZIKANE LOCATION. IXOPO USING THE SAME ROUTE AS FORWARD ROUTE.	ROAD IN	TO CREIGHTON VILLAGE (PICKING AND DROPPING OF
12.8	22069U22069U00051098 - IXOPO TO MAHEHLE		
	FROM IXOPO TAXI RANK, TURN RIGHT INTO P312 ROAD AFTER 1KM TURN L ROAD AFTER ABOUT 8KM ON P122 TURN LEFT INTO D380 ROAD 3KM TURN PASSENGERS ALONG THE ROUTE. RETURN TO IXOPO USING THE SAME RO	RIGHT IN	D P23?1 ROADAMD AFTER ABOUT 30KM TURN LEFT INTO P122 ITO D724 ROAD TO MAHEHLE. PICKING ND DROPPING OF
12.9	22069U22069U00051099 - IXOPO TO EMAZABEKWENI		
	IXOPO TO EMAZABEKWENI TURN RIGHT INTO P312 ROAD FROM P 312 ROAI ROAD ABOUT 8KM TURN RIGHT INTO A2350 ROAD OR LEFT INTO D960 ROAI IXOPO USING THE SAME ROUTE.	D TURN I D.PICKIN	RIGHT INTO P222 ROAD ABOUT 20KM TURN RIGHT INTO P112 G AND DROPPING PASSENGERS ALONG THE ROUTE. RETUN TO
12.10	22069U22069U00051100 - IXOPO TO NOKWEJA		
	FROM IXOPO TAXI RANK TURN LEFT INTO P312 ROAD TURN INTO P408 RO. 10KM AND TURN LEFT INTO P112 ROAD, PROCEED ABOUT 10KM AND TURN PASSENGERS ALONG THE ROUTE. RETURN TO IXOPO USING THE SAME RO	LEFT IN	
12.11	22069U22069U00051102 - IXOPO TO SANDANEZWE FARM		
	FROM IXOPO TAXI RANK, TURN RIGHT INTO P312 ROAD AND TURN LEFT IN INTO D818 TO SANDANEZWE FARM. NO PICKING AND DROPPING PASSENG		
12.12	22069U2206A010051101 - IXOPO TO RICHMOND FROM IXOPO TAXI RANK TURN RIGHT INTO P312 AFTER 1KM TURN LEFT IN PROCEED TO SHEPTONE STREET AND NELSON STREET TAXI RANKS. NO P IXOPO USING THE SAME ROUTE.		
12.13	22069U2206LS10051133 - IXOPO TAXI RANK TO DURBAN.		
	FROM IXOPO RANK, TURN RIGHT INTO P312 ROAD, TURN TO LEFT P5-2 RO/ THORNVILLE INTO DURBAN ROAD, INTO N3, PASS TOLLGATE, INTO OLD DU LEFT INTO WEST STREET, LEFT INTO BROOK STREET RANK 68B. OFFLOAD	TCH RO	AD, LEFT INTO MARKET STREET, PASS BEREA RAILWAY STATION,
12.14	22069U3202D410051093 - IXOPO TO UMZIMKULU		
	FROM IXOPO TAXI RANK TURN THE LEFT INTO P312 ROAD AFTER 2KM TUR TUN LEFT INTO UMZIMKULU TAXI RANK. PICKING AND DROPPING OF PASSE ROUTE		
	·		-



LGKZNG33-2022-NOV

1)	Application Number: APP0146926	2)	Gazette Number: LGKZNG33-2022-NOV
3)	Applicant: UJ MNTAMBO ID NO. 5707100265086 Association: OSIZWENI UTRECHT B.TAXI ASSOCIATION	4)	Applicant Address: PO BOX 51724 OSIZWENI
5)	Existing Licence Holder: NOT APPLICABLE ID NO. NOT APPLICABLE	6)	2952 Existing Licence Holder Address: NOT APPLICABLE
7)	Type of application: NEW OPERATING LICENCE	8)	Operating Licence Number: LGKZN0103000185
9)	Vehicle Type: MINIBUS	10)	1 X 15 (SEATED) + 0 (STANDING)
11)	Region: AMAJUBA		
12.1	2202BQ2207BP10189241 - NEWCASTLE TO DUNDEE		
	FROM NEWCASTLE TAXI RANK, LEFT KIRKLAND, RIGHT ALLEN STREET, RIG	HT N11,	LEFT R621 LEFT R68 TO DUNDEE TAXI RANK AND RETURN
12.2	2100F521003Q10047402 - UTRECHT TO NEWCASTLE FROM UTRECHT TAXI RANK INTO R34, INTO MR483, INTO N11, INTO ALLEN S	STREET,	RIGHT INTO VOORTREKKER STREET TO TERMINAS STREET TAXI
12.3	RANK IN NEWCASTLE. 2202BS2100F600047408 - OSIZWENI TAXI RANK TO UTRECHT TAXI RANK		
12.0	FROM OSIZWENI TAXI RANK, RIGHT INTO MR483, LEFT R34, RIGHT TO UTRE	CUT TA	VI DANIZ AND DETLIDA
12.4	2202BS2100F500047413 - OSIZWENI POST OFFICE TO NEWCASTLE (TERMIN		
	FROM OSIZWENI POST OFFICE ALONG OSIZ3 STREET, TURN LEFT INTO OB STREET, TURN LEFT INTO OSIZ1 STREET, TURN LEFT INTO MR483, LEFT IN RIGHT INTO VOORTREKKER STREET TO TERMINUS STREET TAXI RANK NE	TO N11,	TURN RIGHT INTO ALLEN STREET, LEFT INTO KIRKLAND STREET,
12.5	2100F62100F500047415 - UMNDOZO VILLAGE (MR483) TO NEWCASTLE (TER	MINUS S	TREET TAXI RANK)
	FROM UMNDOZO VILLAGE MR483, TURN LEFT INTO N11 ROAD RIGHT INTO VOORTREKKER STREET, RIGHT INTO TERMINUS STREET TAXI RANK NEWO		
12.6	2202BS2100F600047418 - OSIZWENI TOP RANK P209 TO KWA-MDAKANE TAX	(I RANK	
	FROM OSIZWENI TOP RANK P209 ROAD TO KWA-MDAKANE TAXI RANK AND	RETUR	N.
12.7	2100F57100LX10047419 - OSIZWENI TO MADADENI		VP DETVIOL
12.8	FROM OSIZWENI TOWNSHIP ALL UNITS TO MADADENI TOWNSHIP ALL SECTOR 2100F62100F500047424 - MAKHANYA TAXI RANK OA75 TO NEWCASTLE (TER		
	FROM MAKHANYA TAXI RANK IN OSIZWENI ALONG OA75, TURN RIGHT INTO INTO ALBERT WESSELS STREET, TURN RIGHT INTO HARDWICK STREET, LE KIRKLAND STREET, RIGHT INTO VOORTREKKER STREET TO TERMINUS STI	OSIZ3 S	STREET, TURN LEFT OSIZ1, TURN LEFT INTO MR483, TURN RIGHT HARDING STREET, RIGHT INTO ALLEN STREET, LEFT INTO
12.9	2100F62100F500047452 - MAKHANYA TAXI RANK TO NEWCASTLE (TERMINU	S STREE	T TAXI RANK)
	FROM MAKHANYA TAXI RANK IN OSIZWENI ALONG OA75 STREET, TURN RIG STREET, TURN RIGHT INTO OB77 STREET, TURN RIGHT INTO OB2 STREET, INTO ALBERT WESSELS STREET, TURN RIGHT INTO HARDWICK STREET, TU KIRKLAND STREET, RIGHT INTO VOORTREKKER STREET TO TERMINUS STR	TURN L JRN LEF	EFT INTO OSIZ1 STREET, TURN LEFT INTO MR483, TURN RIGHT T INTO HARDING STREET, RIGHT INTO ALLEN STREET, LEFT INTO
12.10	2202BQ2206LS10189243 - NEWCASTLE TO DURBAN		
	FROM NEWCASTLE TAXI RANK TURN LEFT INTO KIRKLAND THEN TURNS RI LEFT INTO N3 THEN TURNS LEFT INTO ALICE STREET THEN TURNS LEFT IN TAXI RANK AND RETURN.		
12.11	2202BQ22076I10189247 - NEWCASTLE TO NONGOMA		
	FROM NEWCASTLE TAXI RANK TURN LEFT INTO KIRKLAND THEN TURNS RIGHT INTO MR483 THEN TURNS RIGHT INTO R34 THEN TURNS LEFT INTO RANK AND RETURN.		
12.12	2202BQ2207J810189248 - NEWCASTLE TO PAULPIETERSBURG		
	FROM NEWCASTLE TAXI RANK TURN LEFT INTO KIRKLAND THEN TURNS RI MR483 THEN TURN RIGHT INTO R34 THEN TURN LEFT INTO R33 THEN TURN		
12.13	2202BQ2202BQ00189240 - UTRECHT TO NEWCASTLE		
	FROM UTRECHT TAXI RANK INTO R34 THEN INTO MR483 THEN INTO N11 TH TO TERMINAS STREET TAXI RANK IN NEWCASTLE.	IEN INTO	O ALLEN STREET THEN RIGHT INTO VOORTREKKER STREET THEN
12.14	2202BQ2207GY10189245 - NEWCASTLE TO NQUTHU		
	FROM NEWCASTLE TAXI RANK TURN LEFT INTO KIRKLAND THEN TURNS RI RIGHT INTO MR483 THEN TURNS RIGHT INTO R34 ONTO NKANDE ROAD TO		
12.15	2202BQ2207XJ10189246 - NEWCASTLE TO EMPANGENI		
	FROM NEWCASTLE TAXI RANK, TURN LEFT INTO KIRKLAND STREET THEN RIGHT INTO MR483 THEN TURN RIGHT INTO R34 THEN TO THE TAXI RANK II		
12.16	K2NPR32000882OL98665 - OSIZWENI TO NEWCASTLE MALL.		
	FROM OSIZWENI TAXI RANK PICK UP PASSENGERS AT OBI STREET, LEFT T PICK UP PASSENGERS, PASS MADADENI INTERSECTION, LEFT TO N11, PIC NEWCASTLE MALL AND RETURN ON THE SAME ROUTE.		



LGKZNG33-2022-NOV

REGION: ALL

Application Number: APP0146931

Applicant: NA MNTAMBO 3)

ID NO. 4012200450089

Association: MADADENI TAXI OWNERS ASSOCIATION

Existing Licence Holder: NOT APPLICABLE **ID NO.** NOT APPLICABLE 5)

Type of application: NEW OPERATING LICENCE 7)

Vehicle Type: MINIBUS 9) Region: AMAJUBA

11)

Gazette Number: LGKZNG33-2022-NOV 2)

4) Applicant Address: HOUSE NO: E9168 SECTION5 MADADENI 2951

Existing Licence Holder Address: 6)

NOT APPLICABLE

Operating Licence Number: LGKZN0103000845 8)

1 X 15 (SEATED) + 0 (STANDING) 10)

12.1 2202BR2202BR00047653 - KWAHOFINA ECANAN SECTION TO MADADENI TOWNSHIP

2202BR2202BR00047653 - KWAHOFINA ECANAN SECTION TO MADADENI TOWNSHIP FROM KWAHOFINA CANAN SECTION NEW SETTLEMENT HOUSING AND THE RIVERSIDE PROCEED STRAIGHT ON ROAD BETWEEN SECTION 3 AND RIVERSIDE HOUSING AT FOUR WAY STOP PROCEED STRAIGHT VIA METHODIST CHURCH VIA SECTION 1 CLINIC AND TAXI RANK, TURN RIGHT AT SECTION 1 RANK PROCEED STRAIGHT TURN LEFT AT KWAMAVUSO CORNER HOUSE PROCEED STRAIGHT TURN LEFT AT LUTHERAN CHURCH PROCEED STRAIGHT TURN RIGHT AT EMBONGOLWENI CHURCH, VIA BP GARAGE VIA AMAJUBA DISTRICT OFFICE IKHWEZI SECTION AND VIA SAPS STATION MADADENI AT ROBOT TURN RIGHT TO TINGAGANE INTERSECTION, TURN RIGHT AT THE ROBOT CROSSING INGAGANE RIVER VIA MATUKUSA NEW TOWNSHIP AT KEYWAY MOTORS (MASTUKUSA) ROBOT PROCEED STRAIGHT VIA RAILWAY STATION KARBOCHEM, TURN LEFT ENTER REWCASTLE, TURN LEFT AT KIRKLAND STREET, TURN RIGHT AT VOORTREKKER STREET PROCEED STRAIGHT ACROSS TERMINUS STREET TAXI RANK RETURN WITH SAME ROUTE TO MADADENI TOWNSHIP. TURN RIGHT AT KEYWAY MOTORS ROBOT INTO ALBERT WESSWLS ROAD VIA EMBHODINI(NEWCASLE TEXTILE INDUSTRIES AND HEAVY ENGINEERING INDUSTRY), PROCEED STRAIGHT ENGEN GARAGE VIA FOUR WAY STOP PROCEED STRAIGHT, TURN RIGHT AT ROBOT VIA KARDBRO TESTING STATION, TURN RIGHT ENTER REPORTED STRAIGHT ENGEN GARAGE VIA FOUR WAY STOP PROCEED STRAIGHT, TURN LEFT AT KINGS HOTEL INTO HARDING STREET PROCEED STRAIGHT, TURN RIGHT AT BP GARAGE AND BRADROWS FURTHERS, INTO ALLEN STREET PROCEED STRAIGHT, TURN LEFT AT KIRKLANDS STREET, TURN RIGHT INTO VOORTRKKER STREET PROCEED STRAIGHT ACROSS TERMINUS STREET ENTER NEWCASTLE APPROVED TAXI RANK RETURN WITH SAME ROUTE TO MADADENI TOWNSHIP. RETURN WITH SAME ROUTE TO MADADENI TOWNSHIP.

2100F52207J510057625 - NEWCASTLE (MADADENI 6) TO VRYHEID 12.2

FROM NEWCASTLE TAXI RANK AND FROM MADADENI SECTION 6 TO VRYHEID FROM NEWCASTLE TAXI RANK IN NEWCASTLE PROCEED STRAIGHT ACROSS TERMINUS STREET, INTO VOORTREKKER STREET, TURN LEFT AT KIRKLAND STREET, TURN RIGHT AT ALLAN STREET (MAIN STREET) PROCEED STRAIGHT VIA ARBOR PARK SUBURBS, TURN LEFT ENTER N11 ROAD PROCEED STRAIGHT, TURN RIGHT INTO P483 PROCEED STRAIGHT TURN LEFT AT CAVERN ROBOT TO (PICK UP POINT) SECTION 6 RETURN THE SAME ROAD TO CAVERN ROBOT, TURN LEFT AT ROBOT, ENTER P483 ROAD, VIA OSIZWENI TO UTRECHT, TURN RIGHT AT UTRECHT ROAD INTERSECTION ENTER R34 ROAD PROCEED.

12.3 2202BR2202BR00057620 - MADADENI (JOBSTOWN / EMASONDEZA) TO MADADENI

FROM KWADANISA STOP JOBSTOWN, TURN RIGHT ON ROAD D1335, VIA ZUKA TRUST FARM, TURN LEFT JOBSTOWN SCHOOL AND ISIKHALISEZWE S. PRIMARY SCHOOL, PROCEED ACROSS THEKU RIVIA MASKRAAL PROCEED STRAIGHT, ENTER SECTION MADADENI, TURN RIGHT AT ISCOR HOSTEL, VIA ISCOR HOSTEL (INGQAYI HOSTEL) PROCEED STRAIGHT TURN LEFT AT EMATSHENI AMHLOPHE, TURN RIGHT AT CORNER HOUSE KWAMDLALOSE PROCEED STRAIGHT TURN LEFT SHOPRITE CHECKERS ENTER CHECKERS PROVED TAXI RANK OFF-LOAD AND RETURN WITH SAME ROUTE TO MASONDEZA. ALTERNAIVE ROUTE FROM KWAMDLALOSE CORNER HOUSE PROCEED STRAIGHT VIA CHECKERS SHOPPING CENTER, VIA SECTION 3 CLINIC, TURN RIGHT AT ROAD INTERSECTION PROCEED STRAIGHT VIA KWASIBALI TURN LEFT AT METHODIST CHURCH PROCEED STRAIGHT VIA SECTION 1 TAXI RANK VIA EKHUZANI, VIA EMBONGOLWENI, VIA BP GARAGE, VIA IKHWEZI SECTION, VIA MADADENI POLICE STATION AT THE ROBOT TURN LEFT PROCEED STRAIGHT ENTER MAGISTRATE AND WELFARE OFFICE PARKING AND LOAD / OFFLOAD. RETURN THE SAME ROUTE TO MADADENI CHECKERS

12.4 2202BR2202BR00057621 - MADADENI TO MADADENI (SIBHASHA KILBARCHAN)

FROM NEWCASTLE TAXI RANK, TURN LEFT INTO TERMINUS STREET, TURN RIGHT AT VOORTREKKER STREET, TURN LEFT AT KIRKLAND STREET,

AND TURN RIGHT AT ALLEN STREET.

ALTERNATIVE.

FROM NEWCASTLE TAXI RANK, TURN RIGHT AT TERMINUS STREET, TURN LEFT AT SUTHERLAND STREET, TURN LEFT AT HOSPITAL VIA PROVINCIAL HOSPITAL NEWCASTLE PRISON TURN RIGHT INTO ALLEN STREET, PROCEED TURN RIGHT INTON11 LADYSMITH ROAD, TURN RIGHT TO INDIAN VILLAGE RETURN SAME ROUTE ACROSS N11, LEFT INTO KILBARCHEN VILLAGE, TURN LEFT AT 4TH AVENUE RETURN SAME ROUTE TURN LEFT INTO INGAGANE ROAD, TURN LEFT TO KILBARCHEN GOLF CLUB RETURN SAME ROUTE TURN LEFT, AT BUTHELEZI STREET VIA OLD POWERSTATION. PROCEED STRAIGHT INTO INGAGANE TOWNSHIP TURN LEFT INTO INGAGANE CLUB INTO 3RD AVENUE AT INGAGANE TOWNSHIP OFFICE RETURN WITH SAME ROUTE TO MADADENI.

ALTERNATIVE

ROUTE FROM NEWCASTLE TAXI RANK PROCEED ACROSS TERMINUS STREET, TURN LEFT AT VOORTREKKER STREET, TURN RIGHT AT KIRKLAND STREET, PROCEED STRAIGHT TURN LEFT AT SUTHERLAND STREET VIA PICK N PAY SHOPPING CENTER VIA TECHNIKON SA. TURN LEFT AT HOSPITAL STREET PROCEED STRAIGHT TURN RIGHT ALLEN STREET VIA ARBOR PARK SUBURB, TURN LEFT ENTER N11 TURN RIGHT INTO P483 ROAD TO MADADENI, OSIZWENI AND UTRECHT, TURN RIGHT KARBOCHEM VIA KARBOCHEM PROCEED STRAIGHT VIA ROY POINT CEMETERY, PROCEED STRAIGHT VIA ROY POINT CEMETERY, PROCEED STRAIGHT ENTER VEZIBUHLE SETTLEMENT (KNOWN AS EMPONGPONGWENI) RETURN WITH THE SAME ROUTE TO NEWCASTLE APPROVED TAXI RANK. ALTERNATIVE TO ROUTE 11TURN RIGHT TO BALLANGEIGCH AND RETURN AND TURN LEFT TO VEZIBUHLE.

12.5 2100F52202BQ00057623 - NEWCASTLE TO NEWCASTLE (IMPONDO/BAHLOKAZI)

FROM NEWCASTLE APPROVED TAXI RANK, TURN RIGHT AT TERMINUS STREET, TURN LEFT AT GURTHERLAND STREET, TURN RIGHT AT SCOTTS STREET, VIA PICK N PAY SHOPPING CENTRE, PROCEED STRAIGHT VIA CAPRICORNA HOTEL, ENTER BOUNDARY STREET AT LENOXTON TOWNSHIP, PROCEED VIA CALTEX GARAGE (PETROL), VIA RICHVIEW CIVIC HALL, VIA BABS SCRAP YARD, VIA NCANDU COMBINED SCHOOL, TURN LEFT AT CHEMSFORD ROAD, VIA FARMERS ASSOCIATION AUCTION SALE, TURN RIGHT TO ROAD D502 TO EKUSENI YOUTH DEVELOPMENT CENTRE, ENTER CHEMPSFORD ROAD, PROCEED STRAIGHT. AT CHEMPSFORD DAM, TURN RIGHT INTO ROAD R621 TO BAHLOKAZI HIGH SCHOOL, RETURN WITH THE SAME ROAD R621 FROM HAIGH SCHOOL VIA CHEMSFORD WATER WORKS. RETURN WITH THE SAME ROUTE FROM GIJIMA SCHOOL R621, TURN RIGHT AT CHELMSFORD DAM. RETURN WITH THE SAME ROUTE APPROVED TAXI RANK.



LGKZNG33-2022-NOV

REGION: ALL

12.6 | 2202BR2100F500057611 - MADADENI TO NEWCASTLE

FROM KWAHOFINA ECANAN SECTION NEW SETTLEMENT HOUSING AND THE RIVERSIDE PROCEED STRAIGHT ON ROAD BETWEEN SECTION 3 AND RIVERSIDE HOUSING AT FOUR WAY STOP PROCEED STRAIGHT VIA METHODIST CHURCH VIA SECTION 1 CLINIC AND TAXI RANK, TURN RIGHT AT SECTION 1 RANK PROCEED STRAIGHT, TURN LEFT AT LUTHERAN CHURCH PROCEED STRAIGHT, TURN RIGHT EMBONGOLWENI CHURCH, VIA BP GARAGE, VIA AMAJUBA DISTRICT OFFICE IKHWEZI SECTION AND VIA SAPS STATION MADADENI AT ROBOT, TURN RIGHT TO INGAGANE INTERSECTION, TURN RIGHT AT THE ROBOT CROSSING INGAGANE RIVER VIA RAILWAY STATION MATUKUSA NEW TOWNSHIP AT KEYWAY MOTORS (MATUKUSA) ROBOT PROCEED STRAIGHT VIA RAILWAY STATION KARBOCHEM, TURN LEFT ENTER ROAD N11 AND TURN RIGHT AT LEN STREET TO NEWCASTLE, VIA ARBOR PARK TOWN HOUSES, PROCEED ON ALLEN STREET ENTER NEWCASTLE, TURN LEFT AT KIRKLAND STREET, TURN RIGHT AT VOORTREKKER STREET PROCEED STRAIGHT ACROSS TERMINUS STREET TAXI RANK. RETURN WITH THE SAME ROUTE TO MADADENI TOWNSHIP.

OF

TURN RIGHT AT KEYWAY MOTORS ROBOT INTO ALBERT WESSELS ROAD VIA EMABHODINI NEWCASTLE TEXTILE INDUSTRIES AND HEAVY ENGINEERING INDUSTRY. PROCEED STRAIGHT, TURN RIGHT AT ROBOT VIA KARDBRO TESTING STATION, TURN RIGHT ENTER HARDWICK STREET, TURN LEFT AT KINGS HOTEL INTO HARDING STREET PROCEED STRAIGHT, TURN RIGHT AT BP GARAGE AND BRAD LOWS FURNISHERS, INTO ALLEN STREET PROCEED STRAIGHT, TURN LEFT AT KINGE HOTOL STRAIGHT, TURN LEFT AT KINGLAND STREET, TURN RIGHT INTO VOORTREKKER STREET PROCEED STRAIGHT ACROSS TERMINUS STREET ENTER NEWCASTLE APPROVED TAXI RANK. RETURN WITH SAME ROUTE TO MADADENI TOWNSHIP.

2)

4)

6)

8)

10)



GAZETTE

LGKZNG33-2022-NOV

REGION: ALL

Gazette Number: LGKZNG33-2022-NOV

Existing Licence Holder Address:

1 X 15 (SEATED) + 0 (STANDING)

Operating Licence Number: LGKZN0103000274

Applicant Address:

NOT APPLICABLE

OSIZWENI 2952

Application Number: APP0146936 1)

3) Applicant: DE MNGUNI ID NO. 5406100414089

Association: OSIZWENI TAXI ASSOCIATION

5)

Type of application: NEW OPERATING LICENCE 7)

Vehicle Type: MINIBUS 9) Region: AMAJUBA 11)

12.1

Existing Licence Holder: NOT APPLICABLE **ID NO.** NOT APPLICABLE

2100F52100F500047716 - OSIZWENI TO NEWCASTLE

(A) OSIZWENI TAXI ASSOCIATION ROUTES TO NEWCASTLE STARTING POINTS

1. FROM SECTION C OSIZWENI (BOB'S SHOPPING COMPLEX).

(A) TURN LEFT TO KHUZANI SHOPPING COMPLEX ON THE INTERSECTIONTURN LEFT TO MSOMI, PROCEED AND TURN RIGHT TO MAKHANYA
ROAD, PROCEED TILL INTERSECTION AND TURN RIGHT FIVE STAR SHOPPINGCENTRE, TURN LEFT TO XOLANI HIGH SCHOOL ROAD, PROCEED
TILLINTERSECTION AND TURN RIGHT TO EMPOMPINI CENTRE THEN TURNLEFT TO (R34) NEWCASTLE ROAD.

(B) TURN RIGHT TO LONG HOMES AREA, PROCEED AND TURN LEFT TO TOPRANK, PROCEED UNTIL VALLEY CAFE INTERSECTION AND TURN RIGHTTO
POLICE STATION ROAD AND ON THE INTERSECTION TURN LEFT TOWARD SIX, ZAMAZAMA, PROCEED TILL MAKHASANA INTERSECTION ANDTURN
RIGHT, PROCEED AND TURN LEFT TO EMPOMPINI, TURN LEFT TO(R34) NEWCASTLE ROAD.

(C) PROCEED TO OSIZWENI HIGH SCHOOL TURN LEFT AND TURN RIGHT TOTOP RANK, PROCEED TILL VALLEY CAFE INTERSECTION, PROCEEDTILL
EGAGASINI GENERAL DEALER, PHUMLA MOASHI GENERAL DEALER, MAKHASANA GENERAL DEALER PROCEED AND TURN LEFT TO EMPOMPINIAREA
AND TURN LEFT TO (R34)NEWCASTLE ROAD.

TO NEWCASTLE

(A) PROCEED FROM MATHUKUSA INTERSECTION WITH (R34) NEWCASTLEROAD TILL N11 (NATIONAL ROAD)TURN TO LEFT TO N11 THEN TURNRIGHT TO LADYSMITH ROAD, ALLEN STREET AND TURN LEFT TOKIRKLAND STREET TURN RIGHT TO VOORTREKKER AND TO TONEWCASTLE TERMINUS AND RETURN.

(B) PROCEED FROM MATHUKUSA INTERSECTION WITH (B34) NEWCASTLEBOAD TILL INTERSECTION TURN RIGHT TO N11 (NATIONAL ROAD) ANDPROCEED TILL THE LEFT OFF-RAMP TO ALBERT WESSEL DRIVE ANDPROCEED TO THE THIRD INTERSECTION AND TURN RIGHT TOLADYSMITH ROAD, ALLEN STREET AND TURN LEFT TO EITHERMURCHISON OR KIRKLAND STREET TURN RIGHT TO VOORTREKKER ROADTO NEWCASTLE TERMINUS AND RETURN ALONG THE RESERVE ROUTE TOOSIZWENI. CONDITIONS: NO PICKING UP OR DROPPING OFF ON THE N34 AND N11

2100F52100F500047719 - OSIZWENI TO NEWCASTLE 12.2

(A) SEVENTIEN, TEKU, NINE MILES TILL MATHUKUSA INTERSECTION AND TURN RIGHT TO NEWCASTLE INDUSTRIAL, PROCEED WITH ASIPHEPHE ROAD TILL ALBERT WESSEL DRIVE ON THE THIRD INTERSECTION TURN RIGHT TO DIESEL STREET AND TURN RIGHT TO GUTENBERG ROAD AND TURN LEFT TO STEPHENSON STREET, PROCEED TILL INTERSECTION AND TURN LEFT TO MARCONI DRIVE, PROCEED AND TURN RIGHT TO ALBERT WESSEL DRIVE INTERSECTION, THEN TURN RIGHT TO FARADAY STREET AND TURN RIGHT TO INDUSTRIA STREET, PROCEED TILL INTERSECTION NEAR CEMETERY AND TURN LEFT TO VAN DER BIJLROAD AND TURN RIGHT TO HARDWICK STREET TURN LEFT TO EITHER HARDING STREET OR MURCHISON STREET ON SECOND INTERSECTION TURN RIGHT TO ALLEN STREET AND TURN LEFT TO KIRKLAND STREET AND TURN RIGHT TO VOORTREKKER ROAD AND PROCEED TILL INTERSECTION WITH (R34) NEWCASTLEROAD TILL N11 (NATIONAL ROAD) TURN LEFT TO N11 THEN TURNRIGHT TO LADYSMITH ROAD, ALLEN STREET AND TURN LEFT TOKIRKLAND STREET TON TO NEWCASTLE TERMINUS AND RETURN TO VOORTREKKER ROAD AND TO NEWCASTLE TERMINUS AND RETURN TO VOORTREKKER ROAD AND TO NEWCASTLE TERMINUS AND RETURN.

AND RETURN.
(II)PROCEED FROM MATHUKUSA INTERSECTION WITH (R34) NEWCASTLE ROAD TILL INTERSECTION TURN RIGHT TO N11 (NATIONAL ROAD) AND PROCEED TILL THE LEFT OFF-RAMP TO ALBERT WESSEL DRIVE AND PROCEED TO THE THIRD INTERSECTION AND TURN RIGHT TO LADYSMITH ROAD, ALLEN STREET AND TURN LEFT TO EITHER MURCHISON OR KIRKLAND STREET, TURN RIGHT TO VOORTREKKER ROAD TO NEWCASTLE TERMINUS AND RETURN

12.3 2202BS2100F500050319 - OSIZWENI TO NEWCASTLE

FROM SECTION C OSIZWENI (BOB?S SHOPPING COMPLEX)

(A) TURN LEFT TO KHUZANI SHOPPING COMPLEX ON THE INTERSECTION TURN LEFT TO MSOMI, PROCEED AND TURN RIGHT TO MAKHANYA ROAD, PROCEED TILL INTERSECTION AND TURN RIGHT TO FIVE STAR SHOPPING CENTRE, TURN LEFT TO XOLANI HIGH SCHOOL ROAD, PROCEED TILL INTERSECTION AND TURN RIGHT TO EMPOMPINI CENTRE THEN TURN LEFT TO (R34) NEWCASTLE ROAD.

(B) TURN RIGHT TO LONG HOMES AREA, PROCEED AND TURN LEFT TO TOP RANK, PROCEED UNTIL VALLEY CAFÉ INTERSECTION AND TURN RIGHT TO POLICE STATION ROAD AND ON THE INTERSECTION TURN LEFT TO WARD SIX, ZAMAZAMA, PROCEED TILL MAKHASANA INTERSECTION AND TURN RIGHT, PROCEED AND TURN LEFT TO EMPOMPINI, TURN LEFT TO (R34) NEWCASTLE ROAD.

(C) PROCEED TO OSIZWENI HIGH SCHOOL TURN LEFT AND TURN RIGHT TO TOP RANK, PROCEED TILL VALLEY CAFÉ INTERSECTION, PROCEED TILL EGAGASINI GENERAL DEALER, PHUMLA MQASHI GENERAL DEALER, MAKHASANA GENERAL DEALER, PROCEED AND TURN LEFT TO EMPOMPINI AREA AND TURN LEFT TO (R34) NEWCASTLE ROAD.

TO NEWCASTLE

A) PROCEED FROM MATHUKUSA INTERSECTION WITH (R34) NEWCASTLE ROAD TILL N11 (NATIONAL ROAD) TURN TO LEFT TO N11 THEN TURN RIGHT TO LADYSMITH ROAD, ALLEN STREET AND TURN LEFT TO KIRKLAND STREET TURN RIGHT TO VOORTREKKER ROAD AND TO NEWCASTLE TERMINUS AND RETURN.

B) PROCEED FROM MATHUKUSA INTERSECTION WITH (R34) NEWCASTLE ROAD TILL INTERSECTION TURN RIGHT TO N11 (NATIONAL ROAD) AND PROCEED TILL THE LEFT OFF-RAMP TO ALBERT WESSEL DRIVE AND PROCEED TO THE THIRD INTERSECTION AND TURN RIGHT TO LADYSMITH ROAD, ALLEN STREET AND TURN LEFT TO EITHER MURCHISON OR KIRKLAND STREET, TURN RIGHT TO VOORTREKKER ROAD TO NEWCASTLE TERMINUS AND RETURN ALONG THE REVERSE ROUTE TO OSIZWENI CONDITIONS: NO PICKING UP OR DROPPING OFF ON THE R34 AND N11



LGKZNG33-2022-NOV

1) Application Number: APPO146049 2) Applicant John Common				
ID NO. 509150393099 Association: MADADENT TAXI OWNERS ASSOCIATION MONDIAL SERISING Licence Holder: NOT APPLICABLE BY Type of application: NEW OPERATING LICENCE	1)	• •	2)	
10 NO. NOT APPLICABLE 7) Type of application: NEW OPERATING LICENCE 8) Operating Licence Number: LGKZN0103000296 9) Vehicle Type: MINIBUS 10) 1 X 15 (SEATED) + 0 (STANDING) 12.1 BIODES20745 (OSD7825 - NEWCASTLE (MADADEN 6) TO VINYHEID PROM NEWCASTLE TAXI RANK AND FROM MADADEN 8) TO VINYHEID PROM NEWCASTLE TAXI RANK AND FROM MADADEN 8 TO VINYHEID PROM NEWCASTLE TAXI RANK AND FROM MADADEN 8 TO VINYHEID PROM NEWCASTLE TAXI RANK AND FROM MADADEN 8 TO VINYHEID PROM NEWCASTLE TAXI RANK AND FROM MADADEN 8 TO VINYHEID PROM NEWCASTLE TAXI RANK AND FROM MADADEN 8 TO VINYHEID 12.2 2100F520071007829 - NEWCASTLE TO VINYHEID 12.3 2100F520071007829 - NEWCASTLE TO VINYHEID 12.4 2100F520071007829 - NEWCASTLE TO VINYHEID 12.5 2100F52008F10057827 - NEWCASTLE TO LONYSMITH PROM NEWCASTLE APPROVED TAXI RANK THEN RIGHT A VOOTITIENCKER, TURN LEFT AT ROBAR STREET TURN LEFT BY THE SAME AND TO CAVEN THE SAME FOULTH TO THE SAME AND TO CAVEN THE SAME FOULTH TO SAME AND TO CAVEN THE SAME FOULTH TO THE SAME FOULTH TO SAME AND TO CAVEN THE SAME FOULTH TO SAME AND THE SAME FOULTH TO NEWCASTLE APPROVED TAXI RANK THEN RIGHT A VOOTITIENCKER, TURN LEFT TO REVIAL AND STREET TURN LEFT TO THE MADADEN THE SAME FOULTH TO NEWCASTLE APPROVED TAXI RANK THE TO LONYSMITH 12.5 2100F52008F10057827 - NEWCASTLE TO LONYSMITH 12.6 2100F52008F10057827 - NEWCASTLE TO LONYSMITH 12.7 2100F52008F10057827 - NEWCASTLE TO LONYSMITH 12.8 2100F52008F10057827 - NEWCASTLE TO LONYSMITH 12.9 2100F52008F10057827 - NEWCASTLE TO LONG STEET TURN LEFT TO NEWCASTLE TO LONG STEET TURN LEFT TO TO REVICAST 12.9 2100F52008F10057827 - NEWCASTLE TO LONG STEET TURN LEFT TO NEWCASTLE TO LONG STEET TURN LEFT TO LONG STEET TURN LEFT TO TO REVICAST 12.9 2100F52008F10057827 - NEWCASTLE TO LONG STEET TURN LEFT TO LONG STEET TURN RIGHT TO LONG STEET TURN RIGHT TO LONG STEET	3)	ID NO. 5809150939089	4)	PO BOX 42 MONDLO
11) Region: MAJUBA 121 PIODESSZOZJS10007625 - NEWCASTLE (MADADENI B) TO VITYHEID FROM NEWCASTLE TAX RAMK IN NEWCASTLE PROCEED STRAIGHT FROM NEWCASTLE TAX RAMK IN STREET TAX RAMK RAMK RAMK IN STREET TAX RAMK RAMK RAMK RAMK IN STREET TAX RAMK RAMK RAMK RAMK RAMK RAMK RAMK RAMK	5)		6)	
12.1 PROGRESSION STORYSES, NEWCASTLE (MODICEN) BY TO VENTHEID PROMO NEWCASTLE TAXI RANK AND FROM MADDEN) BY TO VENTHEID PROMO NEWCASTLE TAXI RANK AND FROM MADDEN SCOTION BY TO VENTHEID FROM NEWCASTLE TAXI RANK IN NEWCASTLE PROCEED STRAIGHT PROCEED STRAIGHT VIA ARBOR PARK SUBURBS, TURN LEFT ENTER IN IT BOAD PROCEED STRAIGHT. TURN RIGHT AT ALLAN STREET (MAN) STREET, THE PROCEED STRAIGHT VIA ARBOR PARK SUBURBS, TURN LEFT ENTER IN IT BOAD PROCEED STRAIGHT. TURN RIGHT INTO PASS PROCEED STRAIGHT AND ARBOR PARK SUBURBS. TURN LEFT ENTER IN IT BOAD PROCEED STRAIGHT. TURN RIGHT INTO PASS PROCEED STRAIGHT AND ARBOR PARK SUBURBS. TURN LEFT TO THE PARK SUBURBS. THE PARK SUBURBS. TURN LEFT TO THE PARK SUBURBS. THE	7)	Type of application: NEW OPERATING LICENCE	8)	Operating Licence Number: LGKZN0103000296
12.2 2005-2020-103057825 - NEWCASTLE TOM MADDEN IS TO YEVHEID FROM NEWCASTLE TAXI RANK IN NEWCASTLE PROCEED STRAIGHT ACROSS TERMINUS STREET, INTO VOORTREKKER STREET, TURN LEFT AT KIRKLAND STREET, TURN LIGHT AT ALLAN STREET (MAIN STREET) PROCEED STRAIGHT ACROSS TERMINUS STREET, TURN LIGHT AT ALLAN STREET (MAIN STREET) PROCEED STRAIGHT AND ARBOR PARK SUBJURS, TURN LIEFT TO THE THEN THIN TO ADD PROCEED STRAIGHT AND ARBOR PARK SUBJURS, TURN LIEFT TO STREET THEN THEN THE ADD PROCEED STRAIGHT AND PROCEED STRAIGHT AND ARBOR PARK SUBJURS, THE TOM THE T	9)	Vehicle Type: MINIBUS	10)	1 X 15 (SEATED) + 0 (STANDING)
FROM NEWCASTLE TAXI RANK AND FROM MADADEN ISECTION & TO VRYHEID FROM NEWCASTLE TAXI RANK IN NEWCASTLE PROCESS STRAINED. FROM THE FIRST INDO VOORTHEEKER STREET, TURN LEFT AT KIRKLAND STREET, TURN HIGHT AT STREET (MAIN STREET). TURN LEFT AT CAVERN POORT TO PICK UP POINT SECTION & RETURN THE SAME ROAD TO CAVERN POORT, TURN LEFT AT ROBOT, ENTER PASS ROAD, VA OSIZWENT TO UTRECHT, TURN INGERT AT ROAD TO CAVERN POORT, TURN LEFT AT ROBOT, ENTER PASS ROAD, VA OSIZWENT TO UTRECHT, TURN INGERT AT ROAD TO CAVERN POORT, TURN LEFT AT ROBOT, ENTER PASS ROAD, VA OSIZWENT TO UTRECHT, TURN RIGHT AT VOORTHEKKER, TURN LEFT TO KIRKLAND STREET. TURN RIGHT ENTER ALLEN STREET TURN RIGHT TO THE LEFT TO HELPHEKKAR. TURN TO THE TO KIRKLAND STREET. TURN RIGHT TO THE SENTER AT THE TO KIRKLAND STREET. TURN RIGHT TO THE SENTER AT T	11)	Region: AMAJUBA		
FROM NEWCASTLE APPROVED TAXI RANK, TURN RIGHT AT VOORTBEKKER, TURN LEFT TO KIRKLAND STREET, TURN LEFT TO RIG, ENTER TURN RIGHT TO N11, TURN LEFT TO HELPMEKAR, TURN TO PETERS ROAD, TURN RIGHT TO COLENSE ROAD, ALEXANDRA ROAD, TURN RIGHT TO HARDING STREET ENTER APPROVED ESTCOURT TAXI RANK RETURN WITH THE SAME ROUTE TO NEWCASTLE FROM NEWCASTLE APPROVED TAXI RANK PROCEED ACROSS TERMINUS STREET ENTER VOORTBEKKER STREET TURN LEFT AT KIRKLAND STREE WITH THE SAME ROUTE TO NEWCASTLE APPROVED TAXI RANK PROCEED ACROSS TERMINUS STREET, TURN LEFT ENTER TOORTBEKKER STREET, TURN LEFT AT KIRKLAND STREE WITH THE SAME ROUTE TO NEWCASTLE APPROVED TAXI RANK PROCEED ACROSS TERMINUS STREET, ENTER VOORTBEKKER STREET, TURN LEFT TO KIRKLAND STREET, TURN RIGHT ENTER ALLEN STREET, TURN LEFT TO NIJ, TURN LEFT TO NIJ, TURN LEFT TO HARD STREET, TURN LEFT TO KIRKLAND STREET, TURN RIGHT ENTER ALLEN STREET, TURN LEFT TO NIJ, TURN LEFT TO HIS PRESENTED. 12.5 2100FS22085 10057829. PIEWCASTLE TO DURBAN PRETERMARITZBURG APPROVED TAXI RANK, PROCEED ACROSS TERMINUS STREET, ENTER VOORTBEKKER STREET, TURN LEFT TO KIRKLAND STREET, TURN LIGHT OCCLENS ORD ROAD, TURN RIGHT TOOR STREET, TURN LEFT TO HIS PRESENTED. 12.5 2100FS22085 10057829. PIEWCASTLE TO DURBAN PRETERMARITZBURG APPROVED TAXI RANK, PROCEED ACROSS TERMINUS STREET, TURN LEFT TO HELP RIGHT TO LEAST STREET THEN PROTECTION TO THE PROPORTION OF THE SAME ROUTE TO NEWCASTLE. 12.5 2100FS22085 10057829. PIEWCASTLE TO DURBAN PROM NEWCASTLE APPROVED TAXI RANK, PROCEED ACROSS TERMINUS STREET, TURN HIGH TO HELP RIGHT TO H		FROM NEWCASTLE TAXI RANK AND FROM MADADÉNI SECTION 6 TO VRYHE ACROSS TERMINUS STREET, INTO VOORTREKKER STREET, TURN LEFT AT PROCEED STRAIGHT VIA ARBOR PARK SUBURBS, TURN LEFT ENTER N11 R TURN LEFT AT CAVERN ROBOT TO (PICK UP POINT) SECTION 6 RETURN THI ROAD, VIA OSIZWENI TO UTRECHT, TURN RIGHT AT UTRECHT ROAD INTERS	KIRKLAN OAD PR E SAME	ND STREET, TURN RIGHT AT ALLAN STREET (MAIN STREET) OCEED STRAIGHT, TURN RIGHT INTO P483 PROCEED STRAIGHT ROAD TO CAVERN ROBOT, TURN LEFT AT ROBOT, ENTER P483
FROM NEWCASTLE APPROVED TAXI RANK PROCEED ACROSS TERMINUS STREET ENTER VOORTREKKER STREET TURN LEFT AT KIRKLAND STREET TURN RIGHT ENTER ALLEN STREET, TURN RIGHT TO THIS RIGHT TO THIS PRIGHT OF THIS JOIN CRAWCHAW STREET, TURN LEFT ENTER LADYSMITH APPROVED TAXI RANK RETURN WITH THE SAME ROUTE TO NEWCASTLE. 12.4 2100F322068710057862. NEWCASTLE TO PITEMMARITZBURG. FROM NEWCASTLE APPROVED TAXI RANK PROCEED ACROSS TERMINUS STREET, ENTER VOORTREKKER STREET, TURN LEFT TO KIRKLAND STREET. TURN RIGHT TOR THE ALLEN STREET, TURN LEFT TO NET. TURN LEFT TO NEWCASTLE. 12.5 12.6 12.6 12.6 12.6 12.6 12.7 12.6 12.7 1		FROM NEWCASTLE APPROVED TAXI RANK, TURN RIGHT AT VOORTREKKER TURN RIGHT TO N11, TURN LEFT TO HELPMEKKAR, TURN TO PETERS ROAD ALEXANDRA ROAD, TURN RIGHT TO HARDING STREET ENTER APPROVED E	, TURN	RIGHT TO COLENSE ROAD, TURN LEFT TO R103, ENTER
FROM NEWCASTLE APPROVED TAXI RANK PROCEED ACROSS TERMINUS STREET, TURN LEFT TO NIT, TURN LEFT TO TO THE LEFT TON TIL, TURN LEFT TO TO THE LEFT TON TIL, TURN LEFT TO TO THE LEFT TON TILL TO PETERS ROAD THROUGH INDUSTRIAL, TURN RIGHT TO COLLENS ROAD. TURN RIGHT TO PETERS ROAD THROUGH INDUSTRIAL, TURN RIGHT TO COLLENS ROAD. TURN RIGHT TO PETERS ROAD THROUGH PIETERMARITZBURG APPROVED TAXI RANK. REPURN WITH THE SAME ROUTE TO NEWCASTLE. 12.5 2100F522061510057629 - NEWCASTLE TO DURBAN FROM NEWCASTLE AND REPORT TO THE TO	12.3	FROM NEWCASTLE APPROVED TAXI RANK PROCEED ACROSS TERMINUS S TURN RIGHT ENTER ALLEN STREET, TURN RIGHT TO N11 JOIN CRAWCHAW		
FROM NEWCASTLE APPROVED TAXI RANK, PROCEED ACROSS TERMINUS STREET, TURN RIGHT AT VOORTREKKER STREET, TURN LEFT INTO KIRKLAND STREET, TURN RIGHT TO COLENSO ROAD, TURN LEFT TO A 10.02 STREET, TURN LEFT TO ALICE STREET, STREET SHOPPING CENTRE. 12.6 2028B02109F90095782 - NEWCASTLE TAXI RANK TO NEWCASTLE TOWILLANDS. FROM TAXI RANK TO TERMINUS STREET TURN LEFT ALICE STREET TURN LEFT INTO KIRKLAND STREET, TURN LEFT INTO ALICE STREET, PROCEED STRAIGHT TURN RIGHT AT DRAKENSBURG DRIVE PROCEED STRAIGHT, VIA MONTE VISTA, TURN LEFT INTO ALICE STRAIGHT TURN WITH SAME ROUTE TO NEWCASTLE TOWILLANDS. 12.6 2100F52076F10057839 - NEWCASTLE TO NONGOMA MADADENI TO SECTION 6 IN NEWCASTLE TO NONGOMA MADADENI SECTION 6 IN NEWCASTLE TO NONGOMA TOWN PROCEED STRAIGHT VIA	12.4	FROM NEWCASTLE APPROVED TAXI RANK PROCEED ACROSS TERMINUS S STREET, TURN RIGHT ENTER ALLEN STREET, TURN LEFT TO N11, TURN LE INDUSTRIAL, TURN RIGHT TO COLENSO ROAD, TURN RIGHT TONS, TURN LE	FT TO HE	ELPMEKKAR ROAD, TURN RIGHT TO PETERS ROAD THROUGH CHURCH STREET, TURN LEFT TO EAST STREET ENTER
FROM MADADENI SHOPPITIE SHOPPING CENTRE. 12.7 2202BQ2100F500057632 - NEWCASTLE TAXI RANK TO NEWCASTLE TOWNLANDS FROM TAXI RANK INTO TERMINUS STREET TURN LEFT ATVOORTREKKER STREET TURN LEFT INTO KIRKLAND STREET, TURN LEFT INTO ALLEN STREET, PROCEED STRAIGHT TURN RIGHT AT DRAKENSBURG DRIVE PROCEED STRAIGHT, VIA MONTE VISTA, TURN LEFT INTO AQUAMARINE DRI TURN RIGHT INTO AMERINES OF PROCEED STRAIGHT TURN RIGHT AT DRAKENSBURG DRIVE PROCEED STRAIGHT, VIA MONTE VISTA, TURN LEFT INTO VICTORIA ROAD PROCEED STRAIGHT VIA AMAJUBA LODGE, CHECKERS SHOPPING CENTRE, TURN RIGHT AT ROBOT INTO ALLEN STREET PICK AND DRIOP TO AND FROM. 12.8 2106F52207610057639 - NEWCASTLE TO NONGOMA MADADENI TO SECTION 6 IN NEWCASTLE TO NONGOMA. FROM MADADENI SECTION 6 PROCEED STRAIGHT TURN RIGHT AT UTRECHT ROAD INTERSECTION ENTER R94 ROAD, VIA OSIZWENI T UTRECHT, TURN RIGHT AT UTRECHT ROAD INTERSECTION ENTER R94 ROAD PROCEED STRAIGHT VIA DRILEF AT BIJO. RIVER ENTER R93 AND R94 TO VEYHEID PROCEED STRAIGHT AT CROSS ROADS BEFORE REACHING WHYHEID ON REACHING R94 ROAD PROCEED STRAIGHT VIA BHEKUZULU TOWNSHIP ENTER R96 ROAD LOUWSBURG, PROCEED STRAIGHT VIA DRILEFONTEIN, VIA CORONATION, TURN RIGHT ENTER R618 ROAD VIA NOOME FOREST, VIA BENEDICT HOSPITAL TO NONGOMA TOWN PROCEED STRAIGHT VIA DRILEFONTEIN, VIA CORONATION, TURN RIGHT FROM MADADENI SECTION 6 PROPANGENI. 12.9 21076F21005810057640 - NEWCASTLE TO SEPANGENI. FROM MADADENI SECTION 6 AND NEWCASTLE TAXI RANK. FROM NEWCASTLE TAXI RANK PROCEED STRAIGHT VIA ARBOR PARK SUBURB, TURN LEFT INTO N11 ROAD PROCEED STRAIGHT TURN RIGHT AT CROSS ROADS BEFORE ENTER R93 ROAD DAND R34 PROCEED STRAIGHT VIA ARBOR PARK SUBURB, TURN LEFT INTO N11 ROAD PROCEED STRAIGHT TURN RIGHT AT CROSS ROADS BEFORE ENTER R93 ROAD AND R34 PROCEED STRAIGHT PARK SUBURB, TURN LEFT INTO N11 ROAD PROCEED STRAIGHT TURN RIGHT AT CROSS ROADS BEFORE ENTERING VEYHEID PROCEED STRAIGHT VIA ARBOR PARK SUBURB, TURN LEFT INTO N11 ROAD PROCEED STRAIGHT TURN LEFT AT THE BLOODRIVER ENTER R93 ROAD AND R34 PROCEED STRAIGHT PARK SUBURB, TO THE PARK SUB	12.5	FROM NEWCASTLE APPROVED TAXI RANK, PROCEED ACROSS TERMINUS S KIRKLAND STREET, TURN RIGHT ENTER ALLEN STREET PROCEED STRAIGH PETERS ROAD, TURN RIGHT TO COLENSO ROAD, TURN LEFT TO R103, TUR ROAD, TURN RIGHT TO MNGENI ROAD ENTER APPROVED DURBAN TAXI RAI	IT, TURÍ N LEFT	N RIGHT TO N11, TURN LEFT TO HELPMEKKAR, TURN RIGHT TO TO N3, TURN LEFT TO ALICE STREET, TURN LEFT TO ALBERT
FROM TAXI RANK INTO TERMINUS STREET TURN LEFT AT VOORTREKKER STREET TURN LEFT INTO KIRKLAND STREET, TURN LEFT INTO ALLEN STREET, PROCEED STRAIGHT TURN RIGHT AT DRAKENSBURG DRIVE PROCEED STRAIGHT TURN RIGHT TURN RIGHT AT DRAKENSBURG DRIVE, TURN LEFT INTO VICTORIA ROAD PROCEED STRAIGHT VIA MAUDIAL LODGE, CHECKERS SHOPPING CENTRE, TURN RIGHT AT ROBOT INTO ALLEN STREET PICK AND DROP TO AND FROM. RETURN WITH SAME ROUTE TO NEWCASTLE TAXI RANK. 12.8 2100F52207610057639 - NEWCASTLE TO NONGOMA MADADENI SECTION 6 PROCEED STRAIGHT TO CAVAN FARM ROBOT, TURN LEFT ROAD INTERSECTION ENTER P483 ROAD, VIA OSIZWENI TURNECHT, TURN RIGHT AT UTRECHT ROAD INTERSECTION ENTER P483 ROAD, VIA OSIZWENI TURNECHT, TURN RIGHT AT UTRECHT ROAD INTERSECTION ENTER P483 ROAD, VIA OSIZWENI TURNECHT, TURN RIGHT AT UTRECHT ROAD INTERSECTION ENTER P483 ROAD, VIA OSIZWENI TURNECHT, TURN RIGHT AT UTRECHT ROAD INTERSECTION ENTER R94 ROAD PROCEED STRAIGHT VIA NHLAZADELO SCHOOL, TURN LEFT AT BLO RIVER ENTER R93 AND R34 TO VHYHEID PROCEED STRAIGHT AT CROSS ROADS BEFORE REACHING VRYHEID ON REACHING R34 ROAD PROCEED STRAIGHT VIA NHLAZADELO SCHOOL, TURN RIGHT ENTER R95 ROAD VIA NEWEDLOT HOSPITAL TO NONGOMA TOWN PROCEED STRAIGHT VIA NHLAZADELO SCHOOL, TURN RIGHT ENTER R95 ROAD VIA DRAWDEN SAME ROUTE TO MADADENI SECTION 6 AND NEWCASTLE. 12.9 2100F521005B10057640 - NEWCASTLE TO EMPANGENI. FROM NEWCASTLE TAXI RANK PROCEED ACROSS TERMINUS STREET INTO VOORTHEKKER STREET, TURN LEFT AT KIRKLAND STREET, TURN RIGHT AT ALLEN STREET PROCEED STRAIGHT VIA ABBOR PARK SUBURB, TURN LEFT INTO NIT ROAD PROCEED STRAIGHT TURN RIGHT TO P483 ROAD VIA BLAAUBOSCH OSIZWENI TO UTRECHT. TURN RIGHT AT UTRECHT ROAD BRO CEED STRAIGHT TURN RIGHT TO P483 ROAD VIA BLAAUBOSCH OSIZWENI TO UTRECHT. TURN RIGHT AT UTRECHT ROAD BRO CEED STRAIGHT TURN RIGHT TO P483 ROAD VIA BLAAUBOSCH OSIZWENI TO UTRECHT. TURN RIGHT AT UTRECHT ROAD BRO CEED STRAIGHT TURN RIGHT SOAD VIA BLAAUBOSCH OSIZWENI TO WAS ARDAD PARK SUBURB, TURN BRO RAAGE ON ROAD TO VORHEID, TURN RIGHT TURN RIGHT TURN RIGHT SURNE BEFORE	12.6	FROM MADADENI SHOPRITE SHOPPING CENTRE TO ALL SECTIONS WITHIN	MADADI	ENI TOWNSHIP. PICK AND DROP TO AND FROM AND TURN TO
MADADENI TO SECTION 6 IN NEWCASTLE TO NONGOMA. FROM MADADENI SECTION 6 PROCEED STRAIGHT TO CAVAN FARM ROBOT, TURN LEFT ROAD INTERSECTION ENTER P483 ROAD, VIA OSIZWENI T UTRICHT, TURN RIGHT AT UTRICHT ROAD INTERSECTION ENTER R34 ROAD PROCEED STRAIGHT VIA NHLAZADELO SCHOOL, TURN LEFT AT BLO RIVER ENTER R33 AND R34 TO VRYHEID PROCEED STRAIGHT AT CROSS ROADS BEFORE REACHING VRYHEID ON REACHING R34 ROAD PROCEED STRAIGHT VIA BHEKUZULU TOWNSHIP ENTER R69 ROAD LOWSBURG, PROCEED STRAIGHT VIA DRIEFONTEIN, VIA CORONATION, TURN RIGHT ENTER R618 ROAD VIA NGOME FOREST, VIA BENEDICT HOSPITAL TO NONGOMA TOWN PROCEED STRAIGHT ENTER NONGOMA TAXI RANK, RETL SAME ROUTE TO MADADENI SECTION 6 AND NEWCASTLE. 2100F521005810057640 - NEWCASTLE TO EMPANGENI. FROM MADADENI SECTION 6 AND NEWCASTLE TAXI RANK, FROM NEWCASTLE TAXI RANK PROCEED ACROSS TERMINUS STREET INTO VOORTREKKER STREET, TURN LEFT AT KIRKLAND STREET, TURN RIGHT AT ALLEN STREET PROCEED STRAIGHT VIA ARBOR PARK SUBURB, TURN LEFT INTO N11 ROAD PROCEED STRAIGHT TURN RIGHT TO P483 ROAD VIA BLAAMBOSCH OSIZWENI TO UTRECHT, TURN RIGHT AT UTRECHT ROA INTERSECTION ENTER R34 ROAD PROCEED STRAIGHT TURN LEFT AT BLOODRIVER ENTER R33 ROAD AND R34 PROCEED STRAIGHT VIA STILWAT BP GARAGE ON ROAD TO VRYHEID, TURN RIGHT AT CROSS ROADS BEFORE ENTERING VRYHEID PROCEED ON R34 ROAD VIA VRYHEID PROCEED STRAIGHT VIA MELMOTH, TURN LEFT AT ENKWALUNI NDUNDULU AREA PROCEED STRAIGHT ON R34 ENTER EMPANGENI MAIN ROAD TURN RIGHT BOXER SHOPPING CENTER ENTER ?4? TAXI RANK EMPANGENI, RETURN SAME ROUTE TO MADADENI SECTION 6 NEWCASTLE. 12.10 2100F52202BQ00057662 - NEWCASTLE TO NORMANDEEN FROM NEWCASTLE TAXI RANK EXIT WITH TERMINUS STREET TURN LEFT TO 34 KIRKLAND STREET TURN RIGHT WITH SCOTT STREET TO LENNOXTON WITH ROAD P39 TO NORMANDIEN PICK AND DROP RETURNING USING SAME ROUTE. 12.11 2202BQ2207B500057663 - NEWCASTLE TO UTRECHT FROM NEWCASTLE TAXI RANK WITH VOORTREKKER STREET TURN LEFT TO 34 KIRKLAND STREET AND TURN LEFT TO 31 ALLEN STREET AND TUR LEFT TO JOIN N11 ROAD TURN RIGHT TO UTRECHT ROAD AND TURN LE	12.7	FROM TAXI RANK INTO TERMINUS STREET TURN LEFT AT VOORTREKKER S STREET, PROCEED STRAIGHT TURN RIGHT AT DRAKENSBURG DRIVE PROC TURN RIGHT INTO AMETHYST ROAD PROCEED STRAIGHT TURN RIGHT AT L STRAIGHT VIA AMAJUBA LODGE, CHECKERS SHOPPING CENTRE, TURN RIG	STREET CEED ST DRAKEN:	RAIGHT, VIA MONTE VISTA, TURN LEFT INTO AQUAMARINE DRIVE, SBURG DRIVE, TURN LEFT INTO VICTORIA ROAD PROCEED
FROM MADADENI SECTION 6 AND NEWCASTLE TAXI RANK. FROM NEWCASTLE TAXI RANK PROCEED ACROSS TERMINUS STREET INTO VOORTREKKER STREET, TURN LEFT AT KIRKLAND STREET, TURN RIGHT AT ALLEN STREET PROCEED STRAIGHT VIA ARBOR PARK SUBURB, TURN LEFT INTO N11 ROAD PROCEED STRAIGHT TURN RIGHT TO PASS ROAD VIA BLAAUBOSCH OSIZWENI TO UTRECHT, TURN RIGHT AT UTRECHT ROA INTERSECTION ENTER R34 ROAD PROCEED STRAIGHT TURN LEFT AT BLOODRIVER ENTER R33 ROAD AND R34 PROCEED STRAIGHT VIA STILWAT BP GARAGE ON ROAD TO VRYHEID, TURN RIGHT AT CROSS ROADS BEFORE ENTERING VRYHEID PROCEED ON R34 ROAD VIA VRYHEID PROCEED STRAIGHT VIA MELMOTH, TURN LEFT AT ENKWALIN INDUNDULU AREA PROCEED STRAIGHT ON R34 ENTER EMPANGENI MAIN ROAD TURN RIGHT BOXER SHOPPING CENTER ENTER ?A? TAXI RANK EMPANGENI, RETURN SAME ROUTE TO MADADENI SECTION 6 NEWCASTLE. 12.10 2100F52202BQ00057662 - NEWCASTLE TO NORMANDEEN FROM NEWCASTLE TAXI RANK EXIT WITH TERMINUS STREET TURN LEFT WITH SUTHERLAND STREET TURN RIGHT WITH SCOTT STREET TO LENNOXTON WITH ROAD P39 TO NORMANDIEN PICK AND DROP RETURNING USING SAME ROUTE. 12.11 2202BQ2207B500057663 - NEWCASTLE TO UTRECHT FROM NEWCASTLE TAXI RANK WITH VOORTREKKER STREET TURN LEFT TO 34 KIRKLAND STREET AND TURN LEFT TO 31 ALLEN STREET AND TURL LEFT TO JOIN N11 ROAD TURN RIGHT TO UTRECHT ROAD AND TURN LEFT TO UTRECHT INTO APPROVED TAXI RANK AND RETURN BACK USING THE SAME ROUTE. 12.12 2100F521004P10057664 - NEWCASTLE TO DUNDEE. FROM NEWCASTLE APPROVED TAXI RANK PROCEED ACROSS TERMINUS STREET, ENTER VOORTREKKER STREET TURN LEFT TO KIRKLAND STREET, TURN RIGHT ENTER ALLEN STREET, PROCEED TURN LEFT TO N11 PROCEED STRAIGHT TURN LEFT TO R621 VIA NDH ENTER PROCEED STRAIGHT TURN LEFT TO R621 VIA NDH ENTER PROCEED STRAIGHT TURN LEFT TO R621 VIA NDH ENTER PROCEED STRAIGHT TURN LEFT TO R621 VIA NDH ENTER PROCEED STRAIGHT TURN LEFT TO R621 VIA NDH ENTER PROCEED STRAIGHT TURN LEFT TO R621 VIA NDH ENTER PROCEED STRAIGHT TURN LEFT TO DUNDEE APPROVED TAXI RANK RETURN WITHOUT STREET.	12.8	MADADENI TO SECTION 6 IN NEWCASTLE TO NONGOMA. FROM MADADENI SECTION 6 PROCEED STRAIGHT TO CAVAN FARM ROBOT UTRECHT, TURN RIGHT AT UTRECHT ROAD INTERSECTION ENTER R34 ROARIVER ENTER R33 AND R34 TO VRYHEID PROCEED STRAIGHT AT CROSS R5 STRAIGHT VIA BHEKUZULU TOWNSHIP ENTER R69 ROAD LOUWSBURG, PRENTER R618 ROAD VIA NGOME FOREST, VIA BENEDICT HOSPITAL TO NONC	AD PROC DADS BE DCEED S	EED STRAIGHT VIA NHLAZADELO SCHOOL, TURN LEFT AT BLOOD FFORE REACHING VRYHEID ON REACHING R34 ROAD PROCEED STRAIGHT VIA DRIEFONTEIN, VIA CORONATION, TURN RIGHT
FROM NEWCASTLE TAXI RANK EXIT WITH TERMINUS STREET TURN LEFT WITH SUTHERLAND STREET TURN RIGHT WITH SCOTT STREET TO LENNOXTON WITH ROAD P39 TO NORMANDIEN PICK AND DROP RETURNING USING SAME ROUTE. 12.11 2202BQ2207B500057663 - NEWCASTLE TO UTRECHT FROM NEWCASTLE TAXI RANK WITH VOORTREKKER STREET TURN LEFT TO 34 KIRKLAND STREET AND TURN LEFT TO 31 ALLEN STREET AND TUP LEFT TO JOIN N11 ROAD TURN RIGHT TO UTRECHT ROAD AND TURN LEFT TO UTRECHT INTO APPROVED TAXI RANK AND RETURN BACK USING TI SAME ROUTE. 12.12 2100F521004P10057664 - NEWCASTLE TO DUNDEE. FROM NEWCASTLE APPROVED TAXI RANK PROCEED ACROSS TERMINUS STREET, ENTER VOORTREKKER STREET TURN LEFT TO KIRKLAND STREET, TURN RIGHT ENTER ALLEN STREET, PROCEED TURN LEFT TO N11 PROCEED STRAIGHT TURN LEFT TO R621 VIA NDH ENTER PROCEED STRAIGHT VIA HUTTERNSPRUT TURN LEFT TO DUNDEE ENTER LANDMAN STREET TURN LEFT ENTER DUNDEE APPROVED TAXI RANK RETURN WI	12.9	FROM MADADENI SECTION 6 AND NEWCASTLE TAXI RANK, FROM NEWCAST VOORTREKKER STREET, TURN LEFT AT KIRKLAND STREET, TURN RIGHT ALLEFT INTO N11 ROAD PROCEED STRAIGHT TURN RIGHT TO P483 ROAD VIA INTERSECTION ENTER R34 ROAD PROCEED STRAIGHT TURN LEFT AT BLOC BP GARAGE ON ROAD TO VRYHEID, TURN RIGHT AT CROSS ROADS BEFOR STRAIGHT VIA MELMOTH, TURN LEFT AT ENKWALINI NDUNDULU AREA PRO	F ALLEN BLAAUB DDRIVEF E ENTEF CEED S	STREET PROCEED STRAIGHT VIA ARBOR PARK SUBURB, TURN IOSCH OSIZWENI TO UTRECHT, TURN RIGHT AT UTRECHT ROAD AND R34 PROCEED STRAIGHT VIA STILWATER RING VRYHEID PROCEED ON R34 ROAD VIA VRYHEID PROCEED TRAIGHT ON R34 ENTER EMPANGENI MAIN ROAD TURN RIGHT AT
LENNOXTON WITH ROAD P39 TO NORMANDIEN PICK AND DROP RETURNING USING SAME ROUTE. 12.11 2202BQ2207B500057663 - NEWCASTLE TO UTRECHT FROM NEWCASTLE TAXI RANK WITH VOORTREKKER STREET TURN LEFT TO 34 KIRKLAND STREET AND TURN LEFT TO 31 ALLEN STREET AND TUFL LEFT TO JOIN N11 ROAD TURN RIGHT TO UTRECHT ROAD AND TURN LEFT TO UTRECHT INTO APPROVED TAXI RANK AND RETURN BACK USING THE SAME ROUTE. 12.12 2100F521004P10057664 - NEWCASTLE TO DUNDEE. FROM NEWCASTLE APPROVED TAXI RANK PROCEED ACROSS TERMINUS STREET, ENTER VOORTREKKER STREET TURN LEFT TO KIRKLAND STREET, TURN RIGHT ENTER ALLEN STREET, PROCEED TURN LEFT TO N11 PROCEED STRAIGHT TURN LEFT TO R621 VIA NDH ENTER PROCEED STRAIGHT VIA HUTTERNSPRUT TURN LEFT TO DUNDEE ENTER LANDMAN STREET TURN LEFT TO NDDEE APPROVED TAXI RANK RETURN WI	12.10	2100F52202BQ00057662 - NEWCASTLE TO NORMANDEEN		
12.11 2202BQ2207B500057663 - NEWCASTLE TO UTRECHT FROM NEWCASTLE TAXI RANK WITH VOORTREKKER STREET TURN LEFT TO 34 KIRKLAND STREET AND TURN LEFT TO 31 ALLEN STREET AND TUFN LEFT TO JOIN N11 ROAD TURN RIGHT TO UTRECHT ROAD AND TURN LEFT TO UTRECHT INTO APPROVED TAXI RANK AND RETURN BACK USING TI SAME ROUTE. 12.12 2100F521004P10057664 - NEWCASTLE TO DUNDEE. FROM NEWCASTLE APPROVED TAXI RANK PROCEED ACROSS TERMINUS STREET, ENTER VOORTREKKER STREET TURN LEFT TO KIRKLAND STREET, TURN RIGHT ENTER ALLEN STREET, PROCEED TURN LEFT TO N11 PROCEED STRAIGHT TURN LEFT TO R621 VIA NDH ENTER PROCEED STRAIGHT VIA HUTTERNSPRUT TURN LEFT TO DUNDEE ENTER LANDMAN STREET TURN LEFT ENTER DUNDEE APPROVED TAXI RANK RETURN WI				
LEFT TO JOIN N11 ROAD TURN RIGHT TO UTRECHT ROAD AND TURN LEFT TO UTRECHT INTO APPROVED TAXI RANK AND RETURN BACK USING THE SAME ROUTE. 12.12 2100F521004P10057664 - NEWCASTLE TO DUNDEE. FROM NEWCASTLE APPROVED TAXI RANK PROCEED ACROSS TERMINUS STREET, ENTER VOORTREKKER STREET TURN LEFT TO KIRKLAND STREET, TURN RIGHT ENTER ALLEN STREET, PROCEED TURN LEFT TO N11 PROCEED STRAIGHT TURN LEFT TO R621 VIA NDH ENTER PROCEED STRAIGHT VIA HUTTERNSPRUT TURN LEFT TO DUNDEE ENTER LANDMAN STREET TURN LEFT ENTER DUNDEE APPROVED TAXI RANK RETURN WI	12.11			
FROM NEWCASTLE APPROVED TAXI RANK PROCEED ACROSS TERMINUS STREET, ENTER VOORTREKKER STREET TURN LEFT TO KIRKLAND STREET, TURN RIGHT ENTER ALLEN STREET, PROCEED TURN LEFT TO N11 PROCEED STRAIGHT TURN LEFT TO R621 VIA NDH ENTER PROCEED STRAIGHT VIA HUTTERNSPRUT TURN LEFT TO DUNDEE ENTER LANDMAN STREET TURN LEFT ENTER DUNDEE APPROVED TAXI RANK RETURN WI		LEFT TO JOIN N11 ROAD TURN RIGHT TO UTRECHT ROAD AND TURN LEFT 1		
STREET, TURN RIGHT ENTER ALLEN STREET, PROCEED TURN LEFT TO N11 PROCEED STRAIGHT TURN LEFT TO R621 VIA NDH ENTER PROCEED STRAIGHT VIA HUTTERNSPRUT TURN LEFT TO DUNDEE ENTER LANDMAN STREET TURN LEFT ENTER DUNDEE APPROVED TAXI RANK RETURN WI	12.12	2100F521004P10057664 - NEWCASTLE TO DUNDEE.		
		STREET, TURN RIGHT ENTER ALLEN STREET, PROCEED TURN LEFT TO N11	PROCE	ED STRAIGHT TURN LEFT TO R621 VIA NDH ENTER PROCEED



LGKZNG33-2022-NOV

REGION: ALL

2202BR2202BR00057620 - MADADENI (JOBSTOWN / EMASONDEZA) TO MADADENI 12.13

FROM KWADANISA STOP JOBSTOWN, TURN RIGHT ON ROAD D1335, VIA ZUKA TRUST FARM, TURN LEFT JOBSTOWN SCHOOL AND ISIKHALISEZWE S. PRIMARY SCHOOL, PROCEED ACROSS THEKU RIVIA MASKRAAL PROCEED STRAIGHT, ENTER SECTION MADADENI, TURN RIGHT AT ISCOR HOSTEL, VIA ISCOR HOSTEL (INGQAYI HOSTEL) PROCEED STRAIGHT TURN LEFT AT EMATSHENI AMHLOPHE, TURN RIGHT AT CORNER HOUSE KWAMDLALOSE PROCEED STRAIGHT TURN LEFT SHOPRITE CHECKERS ENTER CHECKERS APPROVED TAXI RANK OFF-LOAD AND RETURN WITH SAME ROUTE TO MASONDEZA. ALTERNAIVE ROUTE FROM KWAMDLALOSE CORNER HOUSE PROCEED STRAIGHT VIA CHECKERS SHOPPING CENTER, VIA SECTION 3 CLINIC, TURN RIGHT AT ROAD INTERSECTION PROCEED STRAIGHT VIA KWASIBALI TURN LEFT AT METHODIST CHURCH PROCEED STRAIGHT VIA SECTION 31 TAXI RANK VIA EKHUZANI, VIA EMBONGOLWENI, VIA BP GARRAGE, VIAI KHWAEJ SECTION, VIA MADADENI POLICE STATION AT THE ROBOT TURN LEFT PROCEED STRAIGHT ENTER MAGISTRATE AND WELFARE OFFICE PARKING AND LOAD / OFFLOAD. RETURN THE SAME ROUTE TO

12.14 2202BR2202BR00057621 - MADADENI TO MADADENI (SIBHASHA KILBARCHAN)

FROM NEWCASTLE TAXI RANK, TURN LEFT INTO TERMINUS STREET, TURN RIGHT AT VOORTREKKER STREET, TURN LEFT AT KIRKLAND STREET, AND TURN RIGHT AT ALLEN STREET.

FROM NEWCASTLE TAXI RANK, TURN RIGHT AT TERMINUS STREET, TURN LEFT AT SUTHERLAND STREET, TURN LEFT AT HOSPITAL VIA PROVINCIAL HOSPITAL NEWCASTLE PRISON TURN RIGHT INTO ALLEN STREET, PROCEED TURN RIGHT INTON11 LADYSMITH ROAD, TURN RIGHT TO INDIAN VILLAGE RETURN SAME ROUTE ACROSS N11, LEFT INTO KILBARCHEN VILLAGE, TURN LEFT AT 4TH AVENUE RETURN SAME ROUTE TURN LEFT INTO INGAGANE ROAD, TURN LEFT TO KILBARCHEN GOLF CLUB RETURN SAME ROUTE TURN LEFT, AT BUTHELEZI STREET VIA OLD POWERSTATION. PROCEED STRAIGHT INTO INGAGANE TOWNSHIP TURN LEFT INTO INGAGANE CLUB INTO 3RD AVENUE AT INGAGANE TOWNSHIP OFFICE RETURN WITH SAME ROUTE TO MADADENI.

AI TERNATIVE

ROUTE FROM NEWCASTLE TAXI RANK PROCEED ACROSS TERMINUS STREET, TURN LEFT AT VOORTREKKER STREET, TURN RIGHT AT KIRKLAND STREET, PROCEED STRAIGHT TURN LEFT AT SUTHERLAND STREET VIA PICK N PAY SHOPPING CENTER VIA TECHNIKON SA. TURN LEFT AT HOSPITAL STREET PROCEED STRAIGHT TURN RIGHT ALLEN STREET VIA ARBOO PARK SUBURB, TURN LEFT ENTER N11 TURN RIGHT INTO P483 ROAD TO MADADENI, OSIZWENI AND UTRECHT, TURN RIGHT KARBOCHEM VIA KARBOCHEM PROCEED STRAIGHT VIA ROY POINT CEMETERY, PROCEED STRAIGHT ENTER VEZIBUHLE SETTLEMENT (KNOWN AS EMPONGPONGWENI) RETURN WITH THE SAME ROUTE TO NEWCASTLE APPROVED TAXI RANK. ALTERNATIVE TO ROUTE 11TURN RIGHT TO BALLANGEIGCH AND RETURN AND TURN LEFT TO VEZIBUHLE

2202BR2202BS00057622 - MADADENI TO OSIZWENI

2202BR2202BS00057622 - MADADENI TO OSIZWENI
FROM MADADENI TO OSIZWENI TOWNSHIP FROM MAGISTRATE OFFICE, MADADENI TOWNSHIP, TURN LEFT ENTER ROAD BETWEEN SECTION 2 AND
MUNICIPALITY OFFICES. TURN RIGHT AT BP GARAGE PROCEED STRAIGHT VIA IMBONGOLWENI CHURCH, VIA KHUZANI SHOPPING CENTRE VIA
METHODIST CHURCH. SECTIONS 1 PROCEED STRAIGHT AT FOUR WAY STOP ON ROAD BETWEEN RIVERSIDE HOUSES AND SECTION 3 TURN RIGHT
AT KWAMABOYA. VIA EHASHINI STOP. VIA ST HOHN CHURCH, TURN RIGHT AT CHECKERS SHOPPING CENTER VIA CLINIC, SECTION 3, TURN LEFT AT
CLINIC, AND PROCEED VIA MADADENI LIBRARY, VIA BEER WHOLESALE DEPORT, VIA MAZIBUYE TESTING STATION, PROCEED STRAIGHT, AT
ZENZELE SHOPPING CENTER, TURN RIGHT AND TURN LEFT VIA MADADENI HOSPITAL ROAD BETWEEN SECTION 6 AND MADADENI HOSPITAL, TURN
LEFT AT AMAZULU HIGH SCHOOL, TURN RIGHT AT ROAD INTERSECTION (ROAD BETWEEN SECTION 6 AND SECTIONY), VIA MADODA SHOPPING
ENTERPRISE, TURN RIGHT AT MADADENI BREWERY VIA MOYOMUHLE TAXI RANK, TURN LEFT AT THE ROBOT ENTER ROAD TO OSIZWENI AND
UTRECHT VIA NINE MILE STOP, VIA BLAAUBOSCH AREA, TURN RIGHT AT EMPANGENI, TURN LEFT ENTER OSIZWENI TOWNSHIP (SOUTH), PROCEED
STRAIGHT VIA QHUBIMFUNDO S. P. SCHOOL AND VIA XOLANI HIGH SCHOOL. TURN RIGHT AT KWAMASHU STOP. TURN LEFT AT MPHAZIMA
RESTAURANT AND HLANGANANI SHOPPING CENTRE, PROCEED STRAIGHT, TURN RIGHT AT ROAD INTERSECTION VIA OSIZWENI BUSINESS ARE, VIA
POST OFFICE (OSIZWENI) AND S.A.P.S. STATION, TURN LEFT PROCEED STRAIGHT TO TOP TANK, TURN LEFT KWAMBHOKO (SAND SUPPLY DEPORT)
VIA LONG HOMES HOUSING, TURN RIGHT AT MATSHEKETSHENI SECTION, VIA KWA BOB SHOPPING CENTRE, AND MASKOPHASINI, TURN LEFT AT
DEPOT. ON THE THIRD ROAD FROM KHUZANI SHOPPING CENTRE, TURN RIGHT VIA KWAMAKHANYA SHOPPING CENTER, TURN RIGHT AT KWA

VILAKAZI CORNER HOUSING, TURN RIGHT AT MATSHEKETSHENI SECTION, VIA KWA BOB SHOPPING CENTRE, AND MASKOPHASINI, TURN LEFT AT
DEPOT. ON THE THIRD ROAD FROM KHUZANI SHOPPING CENTRE, TURN RIGHT VIA KWAMAKHANYA SHOPPING CENTER, TURN RIGHT VIA KAKALASPAN AREA (RURAL AREA) VIA MILLENNIUM CASH STORE. EMPOMP

12.16

2100F52207l010057635 - NEWCASTLE TO MONDLO
FROM APPROVED TAXI RANK IN NEWCASTLE PROCEED STRAIGHT ACROSS TERMINUS STREET INTO VOORTREKKER STREET, TURN LEFT AT
KIRKLAND STREET, TURN RIGHT AT ALLEN STREET PROCEED STRAIGHT, VIA ARBOR PARK SUBURB. TURN LEFT ENTER N11 ROAD, TURN RIGHT
INTO P483 ROAD VIA OSIZWENI TO UTRECHT, TURN RIGHT AT UTRECHT ROAD INTERSECTION ENTER ROAD R34 ROAD. PROCEED STRAIGHT AT
BLOOD RIVER PROCEED STRAIGHT ACROSS R33 ROAD ENTER P54 ROAD TO NQUTHU, TURN LEFT AT KWAGRACE SHOPPING CENTRE PROCEED STRAIGHT ON THAT ROAD ENTER MONDLO. TURN LEFT TO MONDLO TAXI RANK. RETURN SAME ROUTE TO NEWCASTLE.

2100F52207GY10057636 - NEWCASTLE TO NQUTU
FROM APPROVES TAXI RANK IN NEWCASTLE PROCEED STRAIGHT ACROSS TERMINUS STREET INTO VOORTREKKER STREET, TURN LEFT AT
KIRKLAND STREET, TURN RIGHT AT ALLEN STREET PROCEED STRAIGHT, VIA ARBOR PARK SUBURB, TURN LEFT ENTER N11 ROAD THEN TURN
RIGHT INTO P483 ROAD VIA OSIZWENI ROAD TO UTRECHT, TURN RIGHT AT UTRECHT ROAD INTERSECTION ENTER R34 ROAD, PROCEED STRAIGHT
AT BLOOD RIVER CROSSROAD PROCEED ACROSS R33 ROAD ENTER P54 ROAD TO NQUTHU APPROVED TAXI RANK DESTINATION, RETURN SAME ROUTE TO NEWCASTLE.

12.18

2202BQ2207J810057637 - NEWCASTLE TO PAULPIETERSBURG FROM NEWCASTLE TAXI RANK, PROCEED STRAIGHT ACROSS TERMINUS STREET INTO VOORTREKKER STREET PROCEED STRAIGHT, TURN LEFT AT FROM NEWCASTLE TAX HANK, PROCEED STRAIGHT ACROSS TERMINUS STREET INTO VOORTHERKER STREET PROCEED STRAIGHT, TURN LEFT AK KIRKLAND STREET, TURN RIGHT AT ALLEN STREET PROCEED STRAIGHT VIA ARBOR PARK SUBURB, TURN LEFT ENTER N11 ROAD PROCEED STRAIGHT, TURN RIGHT INTO P483 VIA OSIZWENI TO UTRECHT, TURN RIGHT AT UTRECHT ROAD INTERSECTION ENTER R34 ROAD PROCEED STRAIGHT, TURN LEFT AT BLOOD RIVER ENTER R33 ROAD AND R34 PROCEED STRAIGHT TO VRYHEID, TURN LEFT AT STILWATER BP GARAGE PROCEED STRAIGHT ENTER R33 ROAD TO PAULPIETERSBURG TURN RIGHT AT KRUGER STREET PROCEED STRAIGHT ENTER PAULPIETERSBURG TAXI RANK. RETURN SAME ROUTE TO NEWCASTLE.

2202BO2207J810057638 - FROM NEWCASTLE TAXI RANK, PROCEED STRAIGHT ACROSS TERMINUS STREET INTO VOORTREKKER STREET PROCEED STRAIGHT, TURN LEFT AT KIRKLAND STREET, TURN RIGHT AT ALLEN STREET PROCEED STRAIGHT VIA ARBOR PARK SUBURB, TURN LEFT ENTER N11 ROAD PROCEED STRAIGHT, TURN RIGHT INTO P483 VIA OSIZWENI TO UTRECHT, TURN RIGHT AT UTRECHT ROAD INTERSECTION ENTER R34 ROAD PROCEED STRAIGHT, TURN LEFT AT BLOOD RIVER ENTER R33 ROAD AND R34 PROCEED STRAIGHT TO VRYHEID, TURN LEFT AT STILWATER BP GARAGE PROCEED STRAIGHT ENTER R33 ROAD TO PAULPIETERSBURG TURN RIGHT AT KRUGER STREET PROCEED STRAIGHT ENTER PAULPIETERSBURG TAXI RANK. RETURN SAME ROUTE TO NEWCASTLE. 12.19

12.20

2202BQ2100HB10057641 - NEWCASTLE TO PONGOLA
FROM NEWCASTLE TAXI RANK PROCEED STRAIGHT ACROSS TERMINUS STREET TURN LEFT AT KIRKLAND STREET TURN RIGHT AT ALLEN STREET
(MAIN STREET) PROCEED STRAIGHT TO ARBOR PARK SUBURB TURN LEFT ENTER N11 ROAD, PROCEED STRAIGHT TURN RIGHT INTO R483 TO
OSIZWENI, UTRECHT TURN RIGHT AT UTRECHT ROAD INTERSECTION ENTER R34 ROAD PROCEED STRAIGHT TURN LEFT AT BLOODRIVER ROAD
INTERSECTION ENTER R33 AND R34 PROCEED STRAIGHT TO STILWATER BP GARAGE TURN RIGHT AT CROSS ROAD BEFORE REACHING VRYHEID
PROCEED ON R34 TO BHEKZULU TOWNSHIP ENTER R68 ROAD TO LOUWSBURG TURN LEFT AT ROAD INTERSECTION ENTER R66 ROAD TO MAGUDU, TURN LEFT ENTER N2 ROAD PROCEED STRAIGHT ENTER PONGOLA TAXI RANK RETURN SAME ROUTE TO NEWCASTLE



LGKZNG33-2022-NOV

REGION: ALL

Operating Licence Number: LGKZN0103000129

Application Number: APP0146952

Applicant: GT MOLEFE 3) ID NO. 5809150939089

Association: MADADENI TAXI OWNERS ASSOCIATION

Existing Licence Holder: NOT APPLICABLE 5)

ID NO. NOT APPLICABLE

Type of application: NEW OPERATING LICENCE

9) Vehicle Type: MINIBUS

Region: AMAJUBA 11)

Gazette Number: LGKZNG33-2022-NOV 2)

4) Applicant Address: MONDLO

Existing Licence Holder Address: 6) NOT APPLICABLE

8) 1 X 15 (SEATED) + 0 (STANDING) 10)

12.1

2202BR2202BR20047653 - KWAHOFINA ECANAN SECTION TO MADADENI TOWNSHIP
FROM KWAHOFINA CANAN SECTION NEW SETTLEMENT HOUSING AND THE RIVERSIDE PROCEED STRAIGHT ON ROAD BETWEEN SECTION 3 AND
RIVERSIDE HOUSING AT FOUR WAY STOP PROCEED STRAIGHT VIA METHODIST CHURCH VIA SECTION 1 CLINIC AND TAXI RANK, TURN RIGHT AT
SECTION 1 RANK PROCEED STRAIGHT TURN LEFT AT KWAMAVUSO CORNER HOUSE PROCEED STRAIGHT TURN LEFT AT LUTHERAN CHURCH
PROCEED STRAIGHT TURN RIGHT AT EMBONGOLWENI CHURCH, VIA BP GARAGE VIA AMAJUBA DISTRICT OFFICE IKHWEZI SECTION AND VIA SAPS
STATION MADADENI AT ROBOT TURN RIGHT TO INGAGANE INTERSECTION, TURN RIGHT AT THE ROBOT CROSSING INGAGANE RIVER VIA MATUKUSA
NEW TOWNSHIP AT KEYWAY MOTORS (MASTUKUSA) ROBOT PROCEED STRAIGHT VIA RAILWAY STATION KARBOCHEM, TURN LEFT ENTER ROAD N11
AND TURN RIGHT INTO ALLEN STREET TO NEWCASTLE, VIA ARBOR PARK TOWN HOUSES, PROCEED ON ALLEN STREET ENTER NEWCASTLE, TURN
LEFT AT KIRKLAND STREET, TURN RIGHT AT VOORTREKKER STREET PROCEED STRAIGHT ACROSS TERMINUS STREET TAXI RANK RETURN WITH
SAME ROUTE TO MADADENI TOWNSHIP TURN RIGHT AT KEYWAY MOTORS ROBOT INTO ALBERT WESSWLS ROAD VIA EMABHODINI(NEWCASLE
TEXTILE INDUSTRIES AND HEAVY ENGINEERING INDUSTRY), PROCEED STRAIGHT ENGEN GARAGE VIA FOUR WAY STOP PROCEED STRAIGHT, TURN
RIGHT AT ROBOT VIA KARDBRO TESTING STATION, TURN RIGHT ENTER HARDWICK STREET, TURN LEFT AT KIRKLANDS
STREET, TURN RIGHT INTO VOORTREKKER STREET PROCEED STRAIGHT ENGEN GARAGE VIA FOUR WAY STOP PROCEED STRAIGHT, TURN RIGHT AT KIRKLANDS
STREET, TURN RIGHT TO WORSHIP TAXI RANK RETURN WITH SAREET PROCEED STRAIGHT, TURN LEFT AT KIRKLANDS
STREET, TURN RIGHT TO MADADENI TOWNSHIP.

RETURN WITH SAME ROUTE TO MADADENI TOWNSHIP.

RETURN WITH SAME ROUTE TO MADADENI TOWNSHIP.

12.2

2100F52207J510057625 - NEWCASTLE (MADADENI 6) TO VRYHEID FROM NEWCASTLE TAXI RANK IN NEWCASTLE PROCEED STRAIGHT ACROSS TERMINUS STREET, INTO VOORTREKKER STREET, TURN LEFT AT KIRKLAND STREET, TURN RIGHT AT ALLAN STREET (MAIN STREET) PROCEED STRAIGHT VIA ARBOR PARK SUBURBS, TURN LEFT ENTER N11 ROAD PROCEED STRAIGHT, TURN RIGHT INTO P483 PROCEED STRAIGHT TURN LEFT AT CAVERN ROBOT TO (PICK UP POINT) SECTION 6 RETURN THE SAME ROAD TO CAVERN ROBOT, TURN LEFT AT ROBOT, ENTER P483 ROAD, VIA OSIZWENI TO UTRECHT, TURN RIGHT AT UTRECHT ROAD INTERSECTION ENTER R34 ROAD PROCEED.

12.3

2100F52202EN10057626 - NEWCASTLE TO ESTCOURT
FROM NEWCASTLE APPROVED TAXI RANK, TURN RIGHT AT VOORTREKKER, TURN LEFT TO KIRKLAND STREET, TURN RIGHT ENTER ALLEN STREET,
TURN RIGHT TO N11, TURN LEFT TO HELPMEKKAR, TURN TO PETERS ROAD, TURN RIGHT TO COLENSE ROAD, TURN LEFT TO R103, ENTER ALEXANDRA ROAD, TURN RIGHT TO HARDING STREET ENTER APPROVED ESTCOURT TAXI RANK. RETURN WITH THE SAME ROUTE TO NEWCASTLE.

12.4 2100F52100BF10057627 - NEWCASTLE TO LADYSMITH.

FROM NEWCASTLE APPROVED TAXI RANK PROCEED ACROSS TERMINUS STREET ENTER VOORTREKKER STREET TURN LEFT AT KIRKLAND STREET, TURN RIGHT ENTER ALLEN STREET, TURN RIGHT TO N11 JOIN CRAWCHAW STREET, TURN LEFT ENTER LADYSMITH APPROVED TAXI RANK RETURN WITH THE SAME ROUTE TO NEWCASTLE.

12.5

2100F522068T10057628 - NEWCASTLE TO PITERMARITZBURG. FROM NEWCASTLE APPROVED TAXI RANK PROCEED ACROSS TERMINUS STREET, ENTER VOORTREKKER STREET, TURN LEFT TO KIRKLAND STREET, TURN RIGHT ENTER ALLEN STREET, TURN LEFT TO N11, TURN LEFT TO HELPMEKKAR ROAD, TURN RIGHT TO PETERS ROAD THROUGH INDUSTRIAL, TURN RIGHT TO COLENSO ROAD, TURN RIGHT TON3, TURN LEFT TO CHURCH STREET, TURN LEFT TO EAST STREET ENTER PIETERMARITZBURG APPROVED TAXI RANK. RETURN WITH THE SAME ROUTE TO NEWCASTLE.

12.6

2100F52206LS10057629 - NEWCASTLE TO DURBAN
FROM NEWCASTLE APPROVED TAXI RANK, PROCEED ACROSS TERMINUS STREET, TURN RIGHT AT VOORTREKKER STREET, TURN LEFT INTO
KIRKLAND STREET, TURN RIGHT ENTER ALLEN STREET PROCEED STRAIGHT, TURN RIGHT TO N11, TURN LEFT TO HELPMEKKAR, TURN RIGHT TO
PETERS ROAD, TURN RIGHT TO COLENSO ROAD, TURN LEFT TO R103, TURN LEFT TO N3, TURN LEFT TO ALICE STREET, TURN LEFT TO ALBERT
ROAD, TURN RIGHT TO MNGENI ROAD ENTER APPROVED DURBAN TAXI RANK CORNER OF UMNGENI ROAD AND OSBORN ROAD. RETURN WITH THE SAME ROUTE TO NEWCASTLE

2202BR2202BR00057631 - MADADENI TO ALL SECTIONS FROM MADADENI SHOPRITE SHOPPING CENTRE TO ALL SECTIONS WITHIN MADADENI TOWNSHIP. PICK AND DROP TO AND FROM AND TURN TO MADADENI SHOPRITE SHOPPING CENTRE

12.8

2202BQ2100F500057632 - NEWCASTLE TAXI RANK TO NEWCASTLE TOWNLANDS
FROM TAXI RANK INTO TERMINUS STREET TURN LEFT AT VOORTREKKER STREET TURN LEFT INTO KIRKLAND STREET, TURN LEFT INTO ALLEN
STREET, PROCEED STRAIGHT TURN RIGHT AT DRAKENSBURG DRIVE PROCEED STRAIGHT, VIA MONTE VISTA, TURN LEFT INTO AQUAMARINE DRIVE,
TURN RIGHT INTO AMETHYST ROAD PROCEED STRAIGHT TURN RIGHT AT DRAKENSBURG DRIVE, TURN LEFT INTO VICTORIA ROAD PROCEED
STRAIGHT VIA AMAJUBA LODGE, CHECKERS SHOPPING CENTRE, TURN RIGHT AT ROBOT INTO ALLEN STREET PICK AND DROP TO AND FROM. RETURN WITH SAME ROUTE TO NEWCASTLE TAXI RANK

2100F522076I10057639 - NEWCASTLE TO NONGOMA 12.9

2100F522076I10057639 - NEWCASTLE TO NONGOMA
MADADENI TO SECTION 6 IN NEWCASTLE TO NONGOMA.
FROM MADADENI SECTION 6 PROCEED STRAIGHT TO CAVAN FARM ROBOT, TURN LEFT ROAD INTERSECTION ENTER P483 ROAD, VIA OSIZWENI TO
UTRECHT, TURN RIGHT AT UTRECHT ROAD INTERSECTION ENTER R34 ROAD PROCEED STRAIGHT VIA NHLAZADELO SCHOOL, TURN LEFT AT BLOOD
RIVER ENTER R33 AND R34 TO VRYHEID PROCEED STRAIGHT AT CROSS ROADS BEFORE REACHING VRYHEID ON REACHING R34 ROAD PROCEED
STRAIGHT VIA BHEKUZULU TOWNSHIP ENTER R69 ROAD LOUWSBURG, PROCEED STRAIGHT VIA DRIEFONTEIN, VIA CORONATION, TURN RIGHT
ENTER R618 ROAD VIA NGOME FOREST, VIA BENEDICT HOSPITAL TO NONGOMA TOWN PROCEED STRAIGHT ENTER NONGOMA TAXI RANK, RETURN
SAME ROUTE TO MADADENI SECTION 6 AND NEWCASTLE.

2100F521005B10057640 - NEWCASTLE TO EMPANGENI.
FROM MADADENI SECTION 6 AND NEWCASTLE TAXI RANK. FROM NEWCASTLE TAXI RANK PROCEED ACROSS TERMINUS STREET INTO
VOORTREKKER STREET, TURN LEFT AT KIRKLAND STREET, TURN RIGHT AT ALLEN STREET PROCEED STRAIGHT VIA ARBOR PARK SUBURB, TURN
LEFT INTO N11 ROAD PROCEED STRAIGHT TURN RIGHT TO P483 ROAD VIA BLAAUBOSCH OSIZWENI TO UTRECHT, TURN RIGHT AT UTRECHT ROAD
INTERSECTION ENTER R34 ROAD PROCEED STRAIGHT TURN LEFT AT BLOODRIVER ENTER R33 ROAD AND R34 PROCEED STRAIGHT VIA STILWATER
BP GARAGE ON ROAD TO VRYHEID, TURN RIGHT AT CROSS ROADS BEFORE ENTERING VRYHEID PROCEED ON R34 ROAD VIA VRYHEID PROCEED
STRAIGHT VIA MELMOTH, TURN LEFT AT ENKWALINI NDUNDULU AREA PROCEED STRAIGHT ON R34 ENTER EMPANGENI MAIN ROAD TURN RIGHT AT
BOXER SHOPPING CENTER ENTER ?A? TAXI RANK EMPANGENI, RETURN SAME ROUTE TO MADADENI SECTION 6 NEWCASTLE.



LGKZNG33-2022-NOV

REGION: ALL

2100F571005R10057656 - NEWCASTLE TO FRANKFORT 12.11

> FROM NEWCASTLE TAXI RANK EXIT WITH VOORTREKKER STREET AND TURN LEFT TO 34 KIRKLAND STREET AND TURN LEFT TO 31 ALLEN STREET AND TURN LEFT TO ROAD R34 TURN RIGHT TO R103 AND TURN LEFT TO R34 ENTER WITH BACK STREET FRANKFORT WITH RIGHT AND TURN RIGHT NAMAHADI STREET ENTER INTO APPROVED TAXI RANK IN FRANKFORT AND RETURN USING THE SAME ROUTE.

12 12 2100E52202BQ00057662 - NEWCASTLE TO NORMANDEEN

> FROM NEWCASTLE TAXI RANK EXIT WITH TERMINUS STREET TURN LEFT WITH SUTHERLAND STREET TURN RIGHT WITH SCOTT STREET TO LENNOXTON WITH ROAD P39 TO NORMANDIEN PICK AND DROP RETURNING USING SAME ROUTE

12.13 2202BQ2207B500057663 - NEWCASTLE TO UTRECHT

> FROM NEWCASTLE TAXI RANK WITH VOORTREKKER STREET TURN LEFT TO 34 KIRKLAND STREET AND TURN LEFT TO 31 ALLEN STREET AND TURN LEFT TO JOIN N11 ROAD TURN RIGHT TO UTRECHT ROAD AND TURN LEFT TO UTRECHT INTO APPROVED TAXI RANK AND RETURN BACK USING THE SAME ROUTE

12.14 2100F521004P10057664 - NEWCASTLE TO DUNDEE.

> FROM NEWCASTLE APPROVED TAXI RANK PROCEED ACROSS TERMINUS STREET, ENTER VOORTREKKER STREET TURN LEFT TO KIRKLAND STREET, TURN RIGHT ENTER ALLEN STREET, PROCEED TURN LEFT TO N11 PROCEED STRAIGHT TURN LEFT TO R621 VIA NDH ENTER PROCEED STRAIGHT VIA HUTTERNSPRUT TURN LEFT TO DUNDEE ENTER LANDMAN STREET TURN LEFT ENTER DUNDEE APPROVED TAXI RANK RETURN WITH SAME ROUTE TO NEWCASTLE

12.15 2202BR2202BR00057620 - MADADENI (JOBSTOWN / EMASONDEZA) TO MADADENI

FROM KWADANISA STOP JOBSTOWN, TURN RIGHT ON ROAD D1335, VIA ZUKA TRUST FARM, TURN LEFT JOBSTOWN SCHOOL AND ISIKHALISEZWE S. PRIMARY SCHOOL, PROCEED ACROSS THEKU RIVIA MASKRAAL PROCEED STRAIGHT, ENTER SECTION MADADENI, TURN RIGHT AT ISCOR HOSTEL, VIA ISCOR HOSTEL (INGQAYI HOSTEL) PROCEED STRAIGHT TURN LEFT AT EMATSHENI AMHLOPHE, TURN RIGHT AT CORNER HOUSE KWAMDLALOSE VIA ISCOR HOSTEL (INGGAY) HOSTEL) PROCEED STRAIGHT TOWN LEFT AT EMATISHEN AMPHILOPHE, TURN HIGHT AT CORNER HOUSE KWAMDLALOS PROCEED STRAIGHT TURN LEFT SHOPRITE CHECKERS ENTER CHECKERS APPROVED TAXI RANK OFF-LOAD AND RETURN WITH SAME ROUTE TO MASONDEZA. ALTERNAIVE ROUTE FROM KWAMDLALOSE CORNER HOUSE PROCEED STRAIGHT VIA CHECKERS SHOPPING CENTER, VIA SECTION 3 CLINIC, TURN RIGHT AT ROAD INTERSECTION PROCEED STRAIGHT VIA KWASIBALI TURN LEFT AT METHODIST CHURCH PROCEED STRAIGHT VIA SECTION 1 TAXI RANK VIA EKHUZANI, VIA EMBONGOLWENI, VIA BP GARRAGE, VIA IKHWEZI SECTION, VIA MADADENI POLICE STATION AT THE ROBOT TURN LEFT PROCEED STRAIGHT ENTER MAGISTRATE AND WELFARE OFFICE PARKING AND LOAD / OFFLOAD. RETURN THE SAME ROUTE TO MADADENI CHECKERS

2202BR2202BR00057621 - MADADENI TO MADADENI (SIBHASHA KILBARCHAN) 12.16

FROM NEWCASTLE TAXI RANK, TURN LEFT INTO TERMINUS STREET, TURN RIGHT AT VOORTREKKER STREET, TURN LEFT AT KIRKLAND STREET, AND TURN RIGHT AT ALLEN STREET.

ALTERNATIVE.

FROM NEWCASTLE TAXI RANK, TURN RIGHT AT TERMINUS STREET, TURN LEFT AT SUTHERLAND STREET, TURN LEFT AT HOSPITAL VIA PROVINCIAL HOSPITAL NEWCASTLE PRISON TURN RIGHT INTO ALLEN STREET, PROCEED TURN RIGHT INTON11 LADYSMITH ROAD, TURN RIGHT TO INDIAN VILLAGE RETURN SAME ROUTE ACROSS N11, LEFT INTO KILBARCHEN VILLAGE, TURN LEFT AT 4TH AVENUE RETURN SAME ROUTE TURN LEFT INTO INGAGANE ROAD, TURN LEFT TO KILBARCHEN GOLF CLUB RETURN SAME ROUTE TURN LEFT, AT BUTHELEZI STREET VIA OLD POWERSTATION. PROCEED STRAIGHT INTO INGAGANE TOWNSHIP TURN LEFT INTO INGAGANE CLUB INTO 3RD AVENUE AT INGAGANE TOWNSHIP OFFICE RETURN WITH SAME ROUTE TO MADADENI.

ROUTE FROM NEWCASTLE TAXI RANK PROCEED ACROSS TERMINUS STREET, TURN LEFT AT VOORTREKKER STREET, TURN RIGHT AT KIRKLAND STREET, PROCEED STRAIGHT TURN LEFT AT SUTHERLAND STREET VIA PICK N PAY SHOPPING CENTER VIA TECHNIKON SA. TURN LEFT AT HOSPITAL STREET PROCEED STRAIGHT TURN RIGHT ALLEN STREET VIA ARBOO PARK SUBURB, TURN LEFT ENTER N11 TURN RIGHT INTO P483 ROAD TO MADADENI, OSIZWENI AND UTRECHT, TURN RIGHT KARBOCHEM VIA KARBOCHEM PROCEED STRAIGHT VIA ROY POINT CEMETERY, PROCEED STRAIGHT ENTER VEZIBUHLE SETTLEMENT (KNOWN AS EMPONGPONGWENI) RETURN WITH THE SAME ROUTE TO NEWCASTLE APPROVED TAXI RANK. ALTERNATIVE TO ROUTE 11TURN RIGHT TO BALLANGEIGCH AND RETURN AND TURN LEFT TO VEZIBUHLE.

12.17 2100F52202BQ00057623 - NEWCASTLE TO NEWCASTLE (IMPONDO/BAHLOKAZI)

FROM NEWCASTLE APPROVED TAXI RANK, TURN RIGHT AT TERMINUS STREET, TURN LEFT AT GURTHERLAND STREET, TURN RIGHT AT SCOTTS STREET, VIA PICK N PAY SHOPPING CENTRE, PROCEED STRAIGHT VIA CAPRICORNA HOTEL, ENTER BOUNDARY STREET AT LENOXTON TOWNSHIP, PROCEED VIA CALTEX GARAGE (PETROL), VIA RICHVIEW CIVIC HALL, VIA BABS SCRAP YARD, VIA NCANDU COMBINED SCHOOL, TURN LEFT AT CHEMSFORD ROAD, VIA FARMERS ASSOCIATION AUCTION SALE, TURN RIGHT TO ROAD D502 TO EKUSEN! YOUTH DEVELOPMENT CENTRE, ENTER CHEMSFORD ROAD, PROCEED STRAIGHT. AT CHEMPSFORD DAM, TURN RIGHT INTO ROAD R621 TO BAHLOKAZI HIGH SCHOOL. RETURN WITH THE SAME ROAD R621 FROM HAIGH SCHOOL VIA CHEMSFORD WATER WORKS. RETURN WITH THE SAME ROUTE FROM GIJIMA SCHOOL R621, TURN RIGHT AT CHELMSFORD DAM. RETURN WITH THE SAME ROUTE TO NEWCASTLE APPROVED TAXI RANK.

12.18 2202BR2100F500057624 - MADADENI TO NEWCASTLE

FROM P1 SECTION 7(P) PROCEED STRAIGHT TO KWAMAKHULUKHULU SUPERMARKET, TURN LEFT AT THE CORNER PROCEED STRAIGHT, TURN RIGHT ENGULUBENI OR KUSAKUSA ENTER M-SECTION 7, VIA EYAKHO SHOPPING COMPLEX PROCEED STRAIGHT VIA EKHAMDUZE STORE, TURN LEFT AT LOKOTHWAYO BRICK & TILE SUPPLY, TURN RIGHT AT EKHAMDUZELIQUOR STORE ENTER L SECTION PROCEED, STRAIGHT TURN RIGHT, AT INTERSECTION, ENTER ROAD BETWEEN SECTION 7 (LO AND SECTION 6, TURN LEFT PROCEED STRAIGHT, VIA AMAZULU HIGH SCHOOL, TURN LEFT AT EYETHU MOTORS SPARES. PROCEED STRAIGHT ON ROAD BETWEEN MADADENI HOSPITAL AND SECTION 6, TURN LEFT AT ZENZELE SHOPPING CENTRE ENTER ROAD BETWEEN SECTION 5 MADADENI HOSPITAL, PROCEED STRAIGHT TURN RIGHT ENTER ROAD SECTION 5 AND OPEN VELD, VIA CRIPPLE CENTRE, VIA CIRCUIT OFFICE, VIA AMAJUBA TECHNOLOGY CENTRE PROCEED STRAIGHT TURN LEFT, VIA AMAJUBA COLLEGE, VIA MAGISTRATES OFFICE, VIA MADADENI POLICE STATION PROCEED STRAIGHT ACROSS ROBOT, TURN RIGHT ON P483 ROAD, TO NEWCASTLE, VIA MATUKUSA NEW SETTLEMENT, TURN RIGHT KEYWAY ROBOT ENTER ASIPHEPHE ROAD PROCEED STRAIGHT ENTER ALBERT WESSELS DRIVE, VIA EMABHODINI PROCEED STRAIGHT VIA ENGINE GARAGE, PROCEED STRAIGHT ACROSS 4 WAY STOP TURN RIGHT AT ROBOT INTO FARADAY STREET, VIA KADBRO VEHICLE TESTING ENTER HARDWICK STREET, TURN OR PROCEED STRAIGHT, TURN RIGHT AT HARDWICK STREET PROCEED STRAIGHT, TURN LEFT. ALLEN STREET PROCEED STRAIGHT, TURN LEFT ALLEN STREET PROCEED STRAIGHT, TURN LEFT ALLEN STREET PROCEED STRAIGHT, TURN LEFT. ALLEN STREET PROCEED STRAIGHT, TURN LEFT ALLEN STREET PROCEED STRAIGHT. TURN LEFT ALLEN STREET PROCEED STRAIGHT. TURN LEFT

2100F52207I010057635 - NEWCASTLE TO MONDLO 12.19

21005/2207/JU1005/639 - NEWCAS ILE TO MONDLU
FROM APPROVED TAXI RANK IN NEWCASTLE PROCEED STRAIGHT ACROSS TERMINUS STREET INTO VOORTREKKER STREET, TURN LEFT AT
KIRKLAND STREET, TURN RIGHT AT ALLEN STREET PROCEED STRAIGHT, VIA ARBOR PARK SUBURB. TURN LEFT ENTER N11 ROAD, TURN RIGHT
INTO P483 ROAD VIA OSIZWENI TO UTRECHT, TURN RIGHT AT UTRECHT ROAD INTERSECTION ENTER ROAD R34 ROAD. PROCEED STRAIGHT AT
BLOOD RIVER PROCEED STRAIGHT ACROSS R33 ROAD ENTER P54 ROAD TO NQUTHU, TURN LEFT AT KWAGRACE SHOPPING CENTRE PROCEED STRAIGHT ON THAT ROAD ENTER MONDLO. TURN LEFT TO MONDLO TAXI RANK. RETURN SAME ROUTE TO NEWCASTLE.



LGKZNG33-2022-NOV

REGION: ALL

12.20 2100F52207GY10057636 - NEWCASTLE TO NQUTU
FROM APPROVES TAXI RANK IN NEWCASTLE PROCEED STRAIGHT ACROSS TERMINUS STREET INTO VOORTREKKER STREET, TURN LEFT AT
KIRKLAND STREET, TURN RIGHT AT ALLEN STREET PROCEED STRAIGHT, VIA ARBOR PARK SUBURB, TURN LEFT ENTER N11 ROAD THEN TURN
RIGHT INTO P483 ROAD VIA OSIZWENI ROAD TO UTRECHT, TURN RIGHT AT UTRECHT ROAD INTERSECTION ENTER R34 ROAD. PROCEED STRAIGHT
AT BLOOD RIVER CROSSROAD PROCEED ACROSS R33 ROAD ENTER P54 ROAD TO NQUTHU APPROVED TAXI RANK DESTINATION, RETURN SAME
ROUTE TO NEWCASTLE.

12.21

2202BQ2207J810057637 - NEWCASTLE TO PAULPIETERSBURG
FROM NEWCASTLE TAXI RANK, PROCEED STRAIGHT ACROSS TERMINUS STREET INTO VOORTREKKER STREET PROCEED STRAIGHT, TURN LEFT AT KIRKLAND STREET, TURN RIGHT AT ALLEN STREET PROCEED STRAIGHT VIA ARBOR PARK SUBURB, TURN LEFT ENTER N11 ROAD PROCEED STRAIGHT, TURN RIGHT INTO P483 VIA OSIZWENI TO UTRECHT, TURN RIGHT AT UTRECHT ROAD INTERSECTION ENTER R34 ROAD PROCEED STRAIGHT, TURN LEFT AT BLOOD RIVER ENTER R33 ROAD AND R34 PROCEED STRAIGHT TO VRYHEID, TURN LEFT AT STILWATER BP GARAGE PROCEED STRAIGHT ENTER R33 ROAD TO PAULPIETERSBURG TURN RIGHT AT KRUGER STREET PROCEED STRAIGHT ENTER PAULPIETERSBURG TAXI RANK. RETURN SAME ROUTE TO NEWCASTLE.

12.22
2202BQ2207J810057638 - FROM NEWCASTLE TAXI RANK, PROCEED STRAIGHT ACROSS TERMINUS STREET INTO VOORTREKKER STREET PROCEED STRAIGHT, TURN LEFT AT KIRKLAND STREET, TURN RIGHT AT ALLEN STREET PROCEED STRAIGHT VIA ARBOR PARK SUBURB, TURN LEFT ENTER N11 ROAD PROCEED STRAIGHT, TURN RIGHT INTO P483 VIA OSIZWENI TO UTRECHT, TURN RIGHT AT UTRECHT ROAD INTERSECTION ENTER R34 ROAD PROCEED STRAIGHT, TURN LEFT AT BLOOD RIVER ENTER R33 ROAD AND R34 PROCEED STRAIGHT TO VRYHEID, TURN LEFT AT STILWATER BP GARAGE PROCEED STRAIGHT ENTER R33 ROAD TO PAULPIETERSBURG TURN RIGHT AT KRUGER STREET PROCEED STRAIGHT ENTER PAULPIETERSBURG TAXI RANK. RETURN SAME ROUTE TO NEWCASTLE.

12.23

2202BQ2100HB10057641 - NEWCASTLE TO PONGOLA
FROM NEWCASTLE TAXI RANK PROCEED STRAIGHT ACROSS TERMINUS STREET TURN LEFT AT KIRKLAND STREET TURN RIGHT AT ALLEN STREET
(MAIN STREET) PROCEED STRAIGHT TO ARBOR PARK SUBURB TURN LEFT ENTER N11 ROAD, PROCEED STRAIGHT TURN RIGHT AT ALLEN STREET
(MAIN STREET) PROCEED STRAIGHT TURN RIGHT AT UTRECHT ROAD INTERSECTION ENTER R34 ROAD PROCEED STRAIGHT TURN LEFT AT BLOODRIVER ROAD
INTERSECTION ENTER R33 AND R34 PROCEED STRAIGHT TO STILWATER BP GARAGE TURN RIGHT AT CROSS ROAD BEFORE REACHING VRYHEID
PROCEED ON R34 TO BHEKZULU TOWNSHIP ENTER R98 ROAD TO LOUWSBURG TURN LEFT AT ROAD INTERSECTION ENTER R66 ROAD TO MAGUDU,
TURN LEFT ENTER N2 ROAD PROCEED STRAIGHT ENTER PONGOLA TAXI RANK RETURN SAME ROUTE TO NEWCASTLE.

12.24 | 2202BR2100F500057611 - MADADENI TO NEWCASTLE

FROM KWAHOFINA ECANAN SECTION NEW SETTLEMENT HOUSING AND THE RIVERSIDE PROCEED STRAIGHT ON ROAD BETWEEN SECTION 3 AND RIVERSIDE HOUSING AT FOUR WAY STOP PROCEED STRAIGHT VIA METHODIST CHURCH VIA SECTION 1 CLINIC AND TAXI RANK, TURN RIGHT AT SECTION 1 RANK PROCEED STRAIGHT, TURN LEFT AT KWAMAVUSO CORNER HOUSE PROCEED STRAIGHT, TURN LEFT AT LUTHERAN CHURCH PROCEED STRAIGHT, TURN RIGHT EMBONGOLWENI CHURCH, VIA BP GARAGE, VIA AMAJUBA DISTRICT OFFICE IKHWEZI SECTION AND VIA SAPS STATION MADADENI AT ROBOT, TURN RIGHT TO INGAGANE INTERSECTION, TURN RIGHT AT THE ROBOT CROSSING INGAGANE RIVER VIA RAILWAY STATION MATUKUSA NEW TOWNSHIP AT KEYWAY MOTORS (MATUKUSA) ROBOT PROCEED STRAIGHT VIA RAILWAY STATION KARBOCHEM, TURN LEFT ENTER ROAD N11 AND TURN RIGHT INTO ALLEN STREET TO NEWCASTLE, VIA ARBOR PARK TOWN HOUSES, PROCEED ON ALLEN STREET ENTER NEWCASTLE, TURN LEFT AT KIRKLAND STREET, TURN RIGHT AT VOORTREKKER STREET PROCEED STRAIGHT ACROSS TERMINUS STREET TAXI RANK. RETURN WITH THE SAME ROUTE TO MADADENI TOWNSHIP.

OR

TURN RIGHT AT KEYWAY MOTORS ROBOT INTO ALBERT WESSELS ROAD VIA EMABHODINI NEWCASTLE TEXTILE INDUSTRIES AND HEAVY ENGINEERING INDUSTRY. PROCEED STRAIGHT VIA ENGINE GARAGE. VIA FOUR WAY STOP PROCEED STRAIGHT, TURN RIGHT AT ROBOT VIA KARDBRO TESTING STATION, TURN RIGHT ENTER HARDWICK STREET, TURN LEFT AT KINGS HOTEL INTO HARDING STREET PROCEED STRAIGHT, TURN RIGHT AT BP GARAGE AND BRAD LOWS FURNISHERS, INTO ALLEN STREET PROCEED STRAIGHT, TURN LEFT AT KIRKLAND STREET, TURN RIGHT INTO VOORTREKKER STREET PROCEED STRAIGHT ACROSS TERMINUS STREET ENTER NEWCASTLE APPROVED TAXI RANK. RETURN WITH SAME ROUTE TO MADADENI TOWNSHIP.



LGKZNG33-2022-NOV

REGION: ALL

Application Number: APP0146953

Applicant: K SITHOLE 3)

ID NO. 4702120419087
Association: ESTCOURT DISTRICT TAXI ASSOCIATION

Existing Licence Holder: NOT APPLICABLE 5)

ID NO. NOT APPLICABLE

Type of application: NEW OPERATING LICENCE 7)

Vehicle Type: MINIBUS 9)

Region: UTHUKELA 11)

2) Gazette Number: LGKZNG33-2022-NOV

4) Applicant Address: PO BOX 793 **ESTCOURT**

Existing Licence Holder Address: NOT APPLICABLE 6)

8) Operating Licence Number: LGKZN0303000580

1 X 14 (SEATED) + 0 (STANDING) 10)

12.1 2202EN2202DH10050186 - ESTCOURT TO LADYSMITH

FROM APPROVED TAXI RANK IN ESCOURT (ALEXANDRA), LEFT INTO HARDING STREET, INTO R103 (FRERE ROAD), RIGHT TO CHIEVELY AND PASS COLENSO ALONG R103, PASS ROOSBOM, STRAIGHT TO LADYSMITH INTO QUEEN STREET, INTO LYELL STREET, INTO ALFRED STREET INTO TAXI RANK OFFLOADING AND PROCEED INTO ILLING ROADTAXI RANK OFFLOADING, LOADING AND RETURN ALONG FORWARD ROUTE IN REVERSE.

2202EY2202EN10050189 - COLENSO TO ESTCOURT 12.2

FROM APPROVED TAXI RANK IN COLENSO STREET, ST GEORGE STREET, TURN RIGHT INTO R74 AND LEFT INTO R103, AND PROCEED ALONG R103, PASS FRERE DIRECT TO ESTCOURT, ALONG LORNE STREET, INTO HARDING STREET, TURN RIGHT TO ALEXANDRA STREET TAXI RANK.

12.3 2202EN2207XJ10050190 - ESCOURT TO EMPANGENI.

FROM APPROVED TAXI RANK IN ESCOURT IN ALEXANDRA STREET, TURN RIGHT INTO HARDING STREET, LEFT INTO ALBERT STREET, TURN RIGHT INTO DRUMMOND ROAD, LEFT INTO R103 AND LEFT INTO R622, PROCEED TOWARD MOOIRIVER, TURN LEFT INTO R74, PASS THROUGH GREYTOWN, BYPASS KRANSKOP, BYPASS SIZABANTU MAPHUMULO, PASSING THROUGH STANGER DIRECT AND TURN LEFT INTO R102, BYPASSING UTHUKELA, MANDINI, GINGINDLOVU AND TURN RIGHT INTO R66, TO EMPANGENI, LEFT INTO TURNER ROAD, INTO EMPANGENI RAIL TAXI RANK, OFFLOADING AND TURN INTO MAIN ROAD (R34), TO OK TAXI RANK, OFFLOADING AND RETURN TO MAIN ROAD, INTO EMPANGENI TAXI RANK ON MAIN ROAD AND RETURN ALONG FORWARD ROUTE IN REVERSE.



LGKZNG33-2022-NOV

REGION: ALL

Application Number: APP0146983 1)

3) Applicant: ZN MBATHA ID NO. 7304045886081

Association: DAMBUZA TAXI ASSOCIATION

Existing Licence Holder: JN BUTHELEZI 5)

ID NO. 5408115195083

Gazette Number: LGKZNG33-2022-NOV 2)

4) Applicant Address: 2067 MNYINGWA ROAD **IMBALLUNIT 3**

Existing Licence Holder Address: 6)

PO BOX 493 PLESSISLAER PIETERMARITZBURG

Type of application: DECEASED TRANSFER Operating Licence Number: LGKZN0403000077 7) 8)

Vehicle Type: MINIBUS 1 X 15 (SEATED) + 0 (STANDING) 10)

Region: UMGUNGUNDLOVU 11)

22069C22068T00055648 - DAMBUZA TO PROFESSOR NYEMBEZI (SYMONS CENTRE) TAXI TERMINAL 12.1

DAMBUZA

9)

DANIBUZA - JOBE BUTCHERY (KPE0016) TO PROFESSOR NYEMBEZI (SYMONS CENTRE) TAXI TERMINAL (KPC0093). ROUTE: DAMBUZA, MACHIBINI, MR7, MOSES MABHIDA (EDENDALE), LANGALIBALELE (LONGMARKET), BOSHOFF.

OUTBOUND: FROM PROFESSOR NYMBEZI (SYMONS CENTRE) TAXI TERMINAL (KPC0093) TO DAMBUZA – JOBE BUTCHERY (KPE0016). ROUTE: PIETERMARITZBURG, PINE, MOSES MABHIDA (EDENDALE), MR7, MACHIBISA, DAMBUZA.

INBOUND: DAMBUZA, MACHIBINI, MR7. MOSES MABHIDA (EDENDALE), LANGALIBALELE (LONGAMARKET), RETIEF, CHURCH.

B. DAMBUZA, MACHIBISA, MR7, MOSES MABHIDA (EDENDALE), LANGALIBALELE (LONGMARKET).
C. PIETERMARITZ, GARFIELD, CHURCH DAMBUZA, MACHIBISA, MR7, MOSES MABHIDA, (EDENDALE), LANGALIBALELE (LONGMARKET). SYMONS, CHURCH, BOSHOFF

OUTBOUND: PIETERMARITZ, WEST STREET BUS/TAXI STATION, WEST JABU NDLOVU (LOOP), MOSES MABHIDA (EDENDALE), MR7, MACHIBISA,

B. PIETERMARITZ, WEST STREET BUS/TAXI STATION, WEST, BURGER, MOSESE MABHIDA (EDENDALE), MR7, MACHIBISA, DAMBUZA.

C. PIETERMARITZ, WEST STREET BUS/TAXI STATION, WEST, PRINCE ALFRED, CAMPSDRIFT, MOSES MABHIDA (EDENDALE), MR7, MACHIBISA, DAMBUZA

RESTRICTIONS

THE OFF- LOADING OF PASSENGERS ALONG MR7 ONLY PERMITTED BETWEEN THE CALUZA ROAD AND MACHIBISA ROAD INTERSECTION (INBOUND ROUTE AND OUTBOUND ROUTE). ON THIS SECTION OF THE ROUTE THE LOADING OF PASSENGERS IS NOT PERMITTED.

22068T22068T00055653 - DAMBUZA TO PROFESSOR NYEMBEZI (SYMONS CENTRE) TAXI TERMINAL 12.2

INBOUND: FROM DAMBUZA-JOBE BUTCHERY KPE001 TO PROFESSOR NYEMBEZI (SYMONS CENTRE) TAXI TERMINAL (KPC0093). ROUTE: DAMBUZA, UNNAMED ROAD, H1, HH2, MACHIBISA, MR7, MOSES MABHIDA (EDENDALE), LANGALIBALELE (LONGAMARKET), BOSHOFF.

OUTBOUND: FROM PIETERMARTZ, PINE, MOSES MABHIDA (EDENDALE), MR7, MACHIBISA, HH2 H1, UNNAMED ROAD, DAMBUZA

ALTERNATE ROUTING

A. DAMBUZA, UNNAMED ROAD, H1, HH2, MACHIBISA, MR7, MOSES MABHIDA (EDENDALE), LANGALIBALELE (LONGMARKET), RETIEF, CHURCH.

B. DAMBUZA, UNNAMED ROAD, H1, HH2, MACHIBISA, MR7, MOSES MABHIDA (EDENDALE), LANGALIBALELE (LONGMARKET), RETIEF, PIETERMARITZ, BOURKE, CHURCH

C. DAMBUZA, UNNAMED ROAD, H1, HH2, MACHIBISA, MR7, MOSES MABHIDA (EDENDALE), LANGALIBALELE (LONGMARKET), RETIEF, CHURCH, PIETERMARTZ, SYMONS, CHURCH, BOSHOFF.

OUTBOUND:

A. PIETERMARITZ, WEST STREET BUS/TAXI STATION, WEST, JABU NDLOVU (LOOP), MOSES MABHIDA (EDENDALE), MR7, MACHIBISA, HH2, H1, UNNAMED ROAD, DAMBUZA.

B. PIETERMARITZ, WEST STREET BUS/TAXI STATION, WEST, BURGER, MOSES MABHIDA (EDENDALE), MR7, MACHIBISA, HH2, H1, UNNAMED ROAD,

C. PIETERMARTZ, WET STREET BUS/TAXI STATION, WEST, PRINCE ALFRED, CAMPSDRIFT, MOSES MABHIDA (EDENDALE), MR7, MACHIBISA, HH2, H1, UNNAMED ROAD, DAMBUZA.

RESTRICTIONS

THE OFF-LOADING OF PASSENGERS ALONG MR7 ONLY PERMITTED BETWEEN THE CALUZA ROAD AND MACHIBISA ROAD INTERSECTIONS (INBOUNDING ROUTE AND OUTBOUND ROUTE). ON THIS SECTION OF THE ROUTE THE LOADING OF PASSENGERS IS NOT PERMITTED.



REGION: ALL

LGKZNG33-2022-NOV

12.3 22068T22068T00055654 - DAMBUZA TO PROFESSOR NYEMBEZI (SYMONS CENTRE) TAXI TERMINAL

ESITEBISINI

ROM: DAMBUZA-JOBE BUTCHERY (KPE0016) TO PROFESSOR NYEMBEZI (SYMONS CENTRE) TAXI TERMINAL (KPC0093).

INBOUND ROUTE: DAMBUZA, SITEBHISINI, MR7, MABHIDA (EDENDALE), LANGALIBALELE (LONGMARKET), BOSHOFF,

OUTBOUND FROM: PROFESSOR NYEMBEZI (SYMONS CENTRE) TAXI TERMINAL (KPC0093) TO (DESTINATION): DAMBUZA-JOBE BUTCHERY (KPE0016). ROUTE: PIETERMARITZ, PINE, MOSES MABHIDA (EDENDALE), MR7, SITEBHISINI, DAMBUZA.

ALTERNATE ROUTING

INBOUND
A. DAMBUZA, SITEBHISINI, MR7, MOSES MABHIDA (EDENDALE), LANGALIBALELE (LONGAMARKET), RETIEF CHURCH.
B. DAMBUZA, SITEBHISINI, MR7, MOSES MABHIDA (EDENDALE), LANGALIBALELE (LONGMARKET), RETIEF, PIETERMARITZ
C. DAMBUZA, SITEBHISINI,MR7, MOSES MABHIDA (EDENDALE), LANGALIBALELE (LONGMARKET), RETIEF PIETERMARITZ, SYMONS, CHURCH, BOSHOFF

OUTBOUND

A. PIETERMARTZ, WEST STREET BUS?TAXI STATION, WEST, JABU NDLOVU (LOOP). MOSES MABHIDA (EDENDALE), MR7, SITEBHISINI, DAMBUZA.
B. PIETERMARITZ, WEST STREET BUS/TAXI STATION, WET, BURGER, MOSES MABHIDA (EDENDALE), MR7, SITEBHISINI, DAMBUZA.
C. PIETERMARITZ, WEST STREET BUS/TAXI STATION, WEST, PRINCE ALFRED, CAMPSDRIFT, MOSES MABHIDA (EDENDALE), MR7, SITEBHISINI,

C. PIETELL. DAMBUZA.

RESTRICTIONSTHE OFF-LOADING OF PASSENGERS ALONG MR7 ONLY PERMITTED BETWEEN THE CALUZA ROAD AND MACHIBISA ROAD INTERSECTIONS (INBOUND ROUTE AND OUTBOUND ROUTE). ON THIS SECTION OF THE ROUTE THE LOADING OF PASSENGERS IS NOT PERMITTED.

22069C22068T00055652 - DAMBUZA TO PROFESSOR NYEMBEZI (SYMONS CENTRE) TAXI TERMINAL 12.4

INBOUND: FROM DAMBUZA JOE BUTCHERY (KPE0016) TO PROFESSOR NYEMBEZI (SYMONS CENTRE) TAXI TERMINAL (KPC0093).
ROUTE: DAMBUZA, MACHIBISA, NANTSHI, UNNMAED ROAD, HH6, HH5, V771, MACHIBISA, HADEBE, LEFT MOUNT PATRIDGE, RIGHT PATA, MACHABISA, MR7, MOSES MABHIDA (EDENDALE), LANGALIBALELE (LONGMARKET), BOSHOFF.

OUTBOUND.

FROM PROFESSOR NYEMBEZI (SYMONS CENTRE) TAXI TERMINAL (KPC0093) TO DAMBUZA-JOBE BUTCHEY (KPE0016).
ROUTE: PITERMARITZ, PINE, MOSES, MABHIDA, (EDENDALE) MR7, MACHIBISA, NANTSHI, UNNAMED ROAD, HH6, HH5, V771, MACHUBISA, HADEBE,
LEFT MOUNT PATRIDGE, RIGHT PATA, MACHIBISA, DAMBUZA.

ALTERNATE ROUTINGS

INBOUND

A. DAMBUZA, MACHIBISA, NANTSHI, UNNMAED ROAD, HH6, HH5, V771, MACHIBISA. HADEBE, LEFT MOUNT PATRIDGE, RIGHT PATA, MACHIBISA, MR7, MOSES MABHIDA (EDENDALE), (LONGMARKET), RIETIEF, CHURCH.

B. DAMBUZA, MACHIBISA, NANTSHI, UNNMAED ROAD, HH6, HH5, V771, MACHIBISA, HADEBE, LEFT MOUNT PATRIDGE, RIGHT PATA, MACHIBISA, MR7, MOSES MABHIDA (EDENDALE), LANGALIBALELE (LONGAMARKET), RETIEF, PIETERMARITZ, SYMONS, CHURCH, BOSHOFF

C. DAMBUZA, MACHIBISA, NATSHI, UNNAMED ROAD PATRIDGE, RIGHT PATA, MACHIBISA, MR7, MOSES MABHIDA (EDENDALE), LANGALIBALELE (LONGMARKET), RETIEF, PIETERMARITZ, STMONS, CHURCH, BOSHOFF.

A. PIETERMARITZ, WEST STREET BUS /TAXI STATION, WEST, JABU NDLOVU (LOOP), MOSES MABHIDA (EDENDALE), MR7, MACHIBISA, NANSTHI, UNNAMED ROAD, HH6, HH5, V771, MACHIBISA, HADEBE, LEFT MOUNT PATRIDGE, RIGHT PATA, MACHIBISA, DAMBUZA.

B. PIETERMARITZ, WEST STREET BUS/TAXI STATION, WET,BURGER, MOSES MABHIDA (EDENDALE), MR7, MACHIBISA, NANTSHI, UNNAMED ROAD, HH6, HH5, V771, MACHIBISA, HADEBE, LEFT MOUNT PATRIDGE, RIGHT PATA, MACHIBISA, DAMBUZA.

C. PIETERMARITZ, WEST STREET BUS/TAXI STATION, WET, PRINCE ALFRED, CAMPSDRIFT, MOSES MABHIDA (EDENDALE), MR7, MACHIBISA, NANTSHI, UNNAMED ROAD, HH6, HH5, V771, MACHIBISA, HADEBE, LEFT MOUNT PATRIDGE, RIGHT PATA, MACHIBISA, DAMBUZA.

THE OFF-LOADING OF PASSENGERS ALONG MR7 ONLY PERMITTED BETWEEN THE CALUZA ROAD AND MACHIBISA ROAD INTERSECTIONS (INBOUND ROUTE AND OUTBOUND ROUTE). ON THIS SECTION OF THE ROUTE THE LOADING OF PASSENGERS IS NOT PERMITTED.



LGKZNG33-2022-NOV

REGION: ALL

Application Number: APP0146991 1)

3) Applicant: SP NDOVELA ID NO. 7603235606088

Association: NYANDEZULU TAXI ASSOCIATION

Existing Licence Holder: R LUSHABA 5)

ID NO. 6309215603084

Gazette Number: LGKZNG33-2022-NOV 2)

4) Applicant Address: O BOX 1272 PORT SHEPSTONE

Existing Licence Holder Address: P O BOX 14001 6)

MARGATE

4275

Type of application: NORMAL TRANSFER Operating Licence Number: LGKZN1003000581 7) 8)

Vehicle Type: MINIBUS 1 X 15 (SEATED) + 0 (STANDING) 10)

Region: UGU-OGWINI 11)

9)

12.1 2206LS22067A10054998 - GUGULETHU TO PORT SHEPSTONE

1. GUGULETHU D916, OKHALWENI, MADLALA, RAILWAY TRACKING, TURN RIGHT TO P55 NORTON FARM. NYANDEZULU RANK, KWANTAKA, BOMELA CHURCH, FAITH CHURCH, KWATATA, NQOKO BOTTLE STORE, MDLUNGWANA, SANGWENI RANK, BETENIA, SPORT GROUND, FLUSNER FARM SETTLEMERNT STORE, TURN LEFT IZOTSHA ROBOTS, ZEST, APOSTODEN, MEMEZI, NORWEGIAN CHURCH, KZT, JOIN NZ MARBURG AND TURN RIGHT MANDELA DRIVE GATES, PORT NATAL, TAJ HOTEL, TURN LEFT ROBOTS AND RIGHT INTO PORT SHEPSTONE RANK DIRECT AND RETURN.

(THESE ARE PICKING AND DROPPINGS)

ALTERNATIVE 1.

GUGULETHU D916 OKHALWENI, MADLALA, RAILWAY TRACKING, TURN LEFT ON P55 PADDOCK ROAD, TURN LEFT AT PLANGWENI, MATHANGE MADLALA, MANSFIELD FARM, LAYNETTE ROAD, D178 MCHUNU STORE, MBUMBAZI, TURN OFF NORTON FARM, NYANDEZULU TAXI RANK, PROCEED WITH PICKUPS AND DROPS ON PARAGRAPH 01 TURN LEFT AT ROBOT T O RIDER STREET TO PORT SHEPSTONE TAXI RANK DIRECT AND RETURN.

GUGULETHU D916 OKHALWENI SPORT GROUNDS, COMMUNITY HALL ESIKHALENI, MZINDLE, KWA MAFU, NO1. THINGWANA BRIDGE, MADWALENI, MZINDLE, KWA MAFU, NO. 1 THINGWANA BRIDGE, MADWALENI, KWAMAFU NO.2, RAILWAY TRACKING TURN RIGHT P55 USING ROUTE STATE ON PARAGRAPH 02.

GUGULETHU D916 OKHALWENI, MADLALA, NSANGWINI, MADLALA TURN RIGHT TO P55 NYANDEZULU, KWANTAKA, BOMELA, KWATATA, ASSEMBLIES OF GOD, SANGWENI, BUYANI, CROSS IZOTSHA ROBOTS P55, FOSI, TURN LEFT MYOLA, DRIVE INN, MC DONALD FARM, NASH GARAGE, BOBOYI RIVER, OSLO BEACH 01, OLSO BEACH 02, DAWN VIEW, SHIP WRECK, HOSPITAL, CORNER STREET, MCARTHUR STREET REYNOLD STREET, DENNIS SHEPSTONE STREET, QUARRY ROAD CROSS ROBOT AT NELSON MANDELA DRIVE INTO RIDER STREET INTO PORT SHEPSTONE TAXI RANK DIRECT

22067A22067A00054999 - NYANDEZULU TO PORT SHEPSTONE 12.2

NYANDEZULU TAXI RANK, MBUTHWENI, SHABENI, THINGWANA RIVER, DAFELENI STORE ROAD A442, MAPHUMULO, NKOMO, DLANGENI ESIKHALENI, NDUMENI FARM TURN OFF DIP TANK, WESELI, BHULUNGA, THAFENI KWAHLONGWA, BHEQU, BRIDGE, INSINGIZI SCHOOL D1055 BACK TO P55 PROCEED TO PORT SHEPSTONE USING PARAGRAPH 01 DIRECT AND RETURN NYANDEZULU P55 PROCEED TO PORT SHEPSTONE TURN RIGHT TO KWAMAMTOLO STORE ROAD A2408, SHIBE TO MASELE, MBELE MKHIZE, MATOTO TURN AROUND PROCEED AND JOIN P55 TO PORT SHEPSTONE TAXI

12.3 2206F42206EZ00055000 - NYANDEZULU TO MARGATE

FROM OHLANGENI (BOUNDARIES), EZIMANGWENI, MAVUNDLA SCHOOL TURN SHELEMBE FLUSNERS FARM, STAND PIPE, MSIKABA A2410, SANGWENI TAXI RANK, BETHANI SPORT GROUND, BUYANI, CROSS ROBOTS P55, FOSI, SHELLY BEACH BUS STOP, TURN RIGHT AND JOIN R620. PICK & PAY, UNION MOTORS, ST MIKES DROP OFF R620, UVONGO BUS STOP, DOUGLAS MITCHEL BIRD PARK DROP OFF, FEDERATED TIMBERS, MANABA, LUCKYS LOMAN, MIDAS, INTO MARINE DRIVE, ROAD, INTO R620, TO MARGATE TAXI.

12.4 2206EZ2206EZ00055001 - SANGWENI TO MARGATE

FROM SANGWENI TAXI RANK TURN LEFT TO ROAD D1014, MZOTHO PICK UP, ZULU GUMBI, MTOLO PICK UP, NKOSI NDWALANE, IZOTSHA RIVER BOUNDARY TURN AROUND TO P55 TOWARDS, MARGATE DIRECT AND RETURN.

12.5 22067A22067A00055002 - ESIGOONGWENLTO PORT SHEPSTONE

> ESIGQOKWENI CRÈCHE, MACHI, TURN RIGHT INTO P55 INYANDEZULU KWANTAKA, BOMELA CHURCH, FAITH MISSION, KWATATA, NQOKO BOTTLE STORE, MDLUNGWANA, SANGWENI, RANK, BETINIA, SPORT GROUND, KLUSNER FARM SETTLEMENT STORE, TURN LEFT IZOTSHA ROBOTS, ZEST, APOSTOLIDEN, MEMEZI, NORWEGIAN CHURCH, KZT JOIN N2 MARBURG AND TURN RIGHT INTO MANDELA DRIVE, BATES, PORT SHEPSTONE TAXI RANK DIRECT AND RETURN

12.6 22067A2206EZ00055003 - ESIGQONGWENI TO MARGATE

FROM ESIGQOKWENI CRÈCHE MACHU TURN RIGHT INTO P55 INYANDEZULU KWANTAKA, BOMELA CHURCH, FAITH MISSION, KWATATA, NQOKO BOTTLE STORE, MDLUNGWANA, SANGWENI RANK, BETINA SPORT GROUND, KLUSNER FARM SETTLEMENT STORE, GO THROUGH IZOTSHA ROBOTS, KWAFOSI, SOUTH COAST MALL, JOIN R620. SHELLY BEACH BUS STOP, UNION MOTORS, ST MITCHEL, UVONGO BUS STOP, DOUGLAS MITCHEL, BIRD PARK DROP OFF, FEDERATED TIMBERS, MANABA, LUCKY LOMATI, MIDAS, TURN LEFT AT ROBOT INTO MARINE DRIVE, MARGATE HOTEL, MARGATE SANDS, TURN RIGHT INTO UPLAND ROAD AND TURN RIGHT INTO ERASMUS ROAD, SAPS, AND TURN LEFT INTO R620 TO MARGATE TAXI RANK DIRECT AND RETURN USING THE SAME ROUTE.



LGKZNG33-2022-NOV

REGION: ALL

Application Number: APP0147010

3) Applicant: PH MAGCABA ID NO. 7004165598082

Association: KWANDENGEZI TAXI OWNERS ASSOCIATION

Existing Licence Holder: NOT APPLICABLE **ID NO.** NOT APPLICABLE 5)

Type of application: NEW OPERATING LICENCE 7)

Vehicle Type: MINIBUS TAXI 9)

Region: DURBAN WEST 11)

12.1

2206RK2206RK00048105 - KWANDENGEZI TO PINETOWN

Operating Licence Number: LKNKZN0117814 8)

Existing Licence Holder Address:

Gazette Number: LGKZNG33-2022-NOV

1 X 9-16 (SEATED) + 0 (STANDING) 10)

Applicant Address:

KWANDENGEZI 3607

NOT APPLICABLE

E419B THUTHUKA ROAD COFFEE FARM

FROM KWANDENGEZI TAXI RANK IN TOM-TOM ROAD, RIGHT INTO AND ALONG OLD RICHMOND ROAD (MR518 WHICH BECOMES MR468), TURN LEFT INTO THE M1, PROCEED INTO AND ALONG RICHMOND ROAD, INTO WESTMEAD AND BACK INTO RICHMOND ROAD, INTO AND ALONG OLD MAIN ROAD, TURN RIGHT INTO ANDERSON STREET TAXI RANK IN PINETOWN, AND RETURN TO KWANDENGEZI TAXI RANK AND RETURN USING THE SAME ROUTE.

2)

4)

6)

KWANDENGEZI TO NEW GERMANY AND RETURN: FROM KWANDENGEZI TAXI RANK IN TOM-TOM ROAD, RIGHT INTO AND ALONG OLD RICHMOND ROAD, TURN LEFT INTO THE MIL PROCEED INTO AND ALONG BICHMOND ROAD, INTO AND ALONG OLD MAIN ROAD, INTO CROMPTON STREET, INTO SHEPSTONE ROAD (M32), INTO ESTON ROAD AND PROCEED TO ANDERSON STREET TAXI RANK ALONG CROMPTON STREET, LAUTH ROAD, GLENUGIE ROAD, OLD MAIN ROAD INTO ANDERSON STREET AND RETURN TO KWANDENGEZI TAXI RANK USING THE SAME ROUTE.

12.2 2206RK21004R00048106 - KWANDENGEZI TO DURBAN METRO

> FROM KWANDENGEZI TAXI RANK IN TOM-TOM ROAD, RIGHT INTO AND ALONG OLD MAIN ROAD, INTO THE M1 WHICH BEBOMCES HIGGINSON HIGHWAY IN AN EASTERLY DIRECTION AND PROCEED INTO GRIMSBY ROAD, INTO SOUTH COAST ROAD, INTO M7, INTO UMBILO ROAD, INTO WARWICK AVENUE, INTO ALICE STREET, LEFT INTO LEOPOLD STREET AND PROCEED TO CANNONGATE TAXI RANK, AND RETURN TO KWANDENGEZI TAXI RANK GENERALLY ALONG THE SAME ROOUTE IN THE OPPOSITE DIRECTION.

NGEZ TAXI HANK GENERALLY ALONG THE SAME ROUCH EIN THE OPPOSITE DIRECTION.

2.2 FROM KWANDENGEZI TAXI RANK IN TOM-TOM ROAD, RIGHT INTO AND ALONG OLD RICHMOND ROAD (MR518 WHICH BECOMES MR468), TURN LEFT INTO M1, PROCEED INTO AND ALONG RICHMOND ROAD TO THE ON-RAMP TO THE N3, TURN RIGHT ONTO THE N3 AND PROCEED ALONG THE WESTERN FREEWAY (EAST) INTO OLD DUTCH ROAD, INTO ALICE STREET, INTO SOLDIERS WAY, RIGHT INTO QUEEN STREET, INTO PINE STREET, INTO HINTO RUSSEL STREET, LEFT INTO LEOPOLD STREET AND PROCEED TO CANNONGATE TAXI RANK, AND RETURN TO KWANDE-NGEZI TAXI RANK GENERALLY ALONG THE SAME ROUTE IN THE OPPOSITE DIRECTION.



LGKZNG33-2022-NOV

REGION: ALL

Gazette Number: LGKZNG33-2022-NOV

Existing Licence Holder Address:

1 X 15 (SEATED) + 0 (STANDING)

Operating Licence Number: NOTAVAILABLE

Applicant Address:

NOT APPLICABLE

AMANZIMTOTI **DURBAN** 4126

CHURCHILL ROAD

Application Number: APP0147012 1)

3) Applicant: MH MCHUNU ID NO. 7203295407087

Association: KWAMNYANDU TAXI OWNERS ASSOCIATION

Existing Licence Holder: NOT APPLICABLE **ID NO.** NOT APPLICABLE 5)

Type of application: NEW OPERATING LICENCE 7)

Vehicle Type: MINIBUS 9)

Region: NINGIZMU 2 11)

12.1

2206QB21004R00049765 - UMLAZI SECTION Z TO DURBAN METRO FROM Z RANK, JOIN SPINAL ROAD, TURN RIGHT INTO SIMELNANE ROAD, TURN RIGHT INTO DINIZULU GROVE, TURN RIGHT INTO BHUBESI PLACE AA, TURN RIGHT INTO NGWENYA GROVE, TURN RIGHT INTO BOYI SIMELANE AVENUE, LEFT INTO MUGABE ROAD, LEFT INTO SOUTH SPINAL ROAD AND TURN RIGHT INTO MUGABE ROAD, LEFT INTO SOUTH SPINAL ROAD AND TURN RIGHT INTO MUGABE ROAD, LEFT INTO SOUTH SPINAL ROAD AND TURN RIGHT INTO MUGABE ROAD, LEFT INTO SOUTH SPINAL ROAD AND TURN RIGHT INTO MUGABE ROAD, LEFT INTO SOUTH SPINAL ROAD AND TURN RIGHT INTO MUGABE ROAD, LEFT INTO SOUTH SPINAL ROAD AND TURN RIGHT INTO MUGABE ROAD, LEFT INTO SOUTH SPINAL ROAD AND TURN RIGHT INTO MUGABE ROAD, LEFT INTO SOUTH SPINAL ROAD AND TURN RIGHT INTO MUGABE ROAD, LEFT INTO SOUTH SPINAL ROAD AND TURN RIGHT INTO MUGABE ROAD, LEFT INTO SOUTH SPINAL ROAD AND TURN RIGHT INTO MUGABE ROAD, LEFT INTO SOUTH SPINAL ROAD AND TURN RIGHT INTO MUGABE ROAD, LEFT INTO SOUTH SPINAL ROAD AND TURN RIGHT INTO MUGABE ROAD, LEFT INTO SOUTH SPINAL ROAD AND TURN RIGHT INTO MUGABE ROAD, LEFT INTO SOUTH SPINAL ROAD AND TURN RIGHT INTO MUGABE ROAD, LEFT INTO SOUTH SPINAL ROAD AND TURN RIGHT INTO MUGABE ROAD, LEFT INTO MUGABE ROAD, LEFT INTO MUGABE ROAD, LEFT INTO MUGABE ROAD, TURN RIGHT INTO MUGABE ROAD, TURN RIGHT INTO MUGABE ROAD, LEFT INTO MUGABE ROAD, L PROCEED AS PER ROUTE 5.

2)

4)

6)

8)

10)

12.2 2206QB21004R00049766 - UMLAZI SECTION Z TO DURBAN METRO

FROM Z RANK, JOIN SOUTH SPINAL ROAD, TURN RIGHT INTO CHICAGO CRESCENT AA AND RETURN RIGHT INTO SOUTH SPINAL ROAD TO CC SECTION, SOUTH SPINAL ROAD, TURN INTO BHAMBATHA STREET, TURN INTO SHAKA CIRCLE (BB). TURN RIGHT INTO BHAMBATHA STREET, TURN LEFT INTO JEQE LN, TURN RIGHT INTO MAFUKUZELA STREET, TURN LEFT INTO MSQHOBOZA CRESCENT, TURN LEFT INTO MNYANDU ROAD, TURN RIGHT INTO NANDI ROAD, LEFT INTO MAFUKUZELA STREET, RIGHT INTO JEQE LN, LEFT INTO SOUTH SPINAL ROAD AND PROCEED AND PROCEED AS

12.3 2206QB21004R00049767 - UMLAZI SECTION Z TO DURBAN METRO

> FROM Z RANK JOIN ROAD 2403 TO PHASE 4.5.6.7.8, LEFT INTO ROAD 2456 INTO ROAD 2474 AND RETURN ALONG ROAD 2456, RIGHT INTO ROAD 2403, RIGHT INTO 107159, RIGHT INTO SOUTH SPINAL ROAD, TURN INTO (MR60), UMBUMBULU ROAD TO Y SECTION PHILANI AREA AND RETURN, TURN LEFT INTO MR60, RIGHT INTO ROAD 2103 U SECTION, TURN LEFT INTO ROAD 2108, RIGHT INTO MAYIBUYE DRIVE, TURN LEFT INTO GUM TREE CRESCENT, JOIN MAYIBUYE DRIVE AND PROCEED AS PER ROUTE 5.

12.4 2206QB21004R00049768 - UMLAZI SECTION Z TO DURBAN METRO

> FROM Z RANK JOIN MKHIWANE STREET, LEFT INTO MAYIBUYE DRIVE, TURN RIGHT INTO ROAD 1603, TURN RIGHT INTO UMDLEBE ROAD, RIGHT INTO BANANA ROAD, LEFT JOIN UMDLEBE ROAD, RIGHT INTO ROAD 1603 INTO ROAD 1703, 1702, UNIT 17, TURN RIGHT, JOIN MANGOSUTHU HIGHWAY AND PROCEED AS PER ROUTE 5.

12.5 2206QB21004R00049769 - UMLAZI SECTION Z TO DURBAN METRO

5.1. FROM Z RANK, JOIN SOUTH SPINAL ROAD, LEFT INTO ROAD 2631 INTO KING SENZANGAKHONA CLOSE AND RETURN RIGHT INTO SOUTH SPINAL ROAD, TURN RIGHT INTO ROAD 2403, INTO MAYIBUYE STREET, TURN LEFT INTO PHAMBILI ROAD, P SECTION, TURN RIGHT INTO MAYIBUYE DRIVE, TURN LEFT INTO ROAD 421 AND JOIN MANGOSUTHU HIGHWAY, V ROBOT, PASS EZIMBUZINI, PASS MSHIYENI HOSPITAL, PASS REUNION, JOIN M30, JOIN M4 FREEWAY TO DURBAN INTO WEST STREET TO POINT ROAD, TURN LEFT INTO FIELD STREET, TURN LEFT INTO PINE STREET, ALONG KINGSGATE TO MARKET, TO RANK 101/50 AND RETURN ALONG THE SAME ROUTE IN REVERSE.

5.2. FROM Z RANK JOIN MKHIWANE STREET, LEFT INTOMAYIBUYE DRIVE, TURN RIGHT INTO ROAD 1603, INTOEPHRAIM MDALA INTO MAPHUMULO ROAD, RIGHT INTOMANGOSUTHU HIGHWAY TO SOUTH COAST ROAD PASS WEMA, MOBENI, CLAIRWOOD, LEFT INTO EDWIN SWALES VCDRIVE RIGHT INTO SARNIA ROAD, INTO UMBILO ROAD, RIGHTINTO BEREA ROAD, LEFT INTO WARWICK AVENUE, RIGHT INTO ALICE STREET, RIGHT INTO MARKET ROAD AND PROCEED TO MARKET RANK 101/50, AND RETURN.

5.3. FROM MANGOSUTHU HIGHWAY, RIGHT INTO ROAD NO.12 AND PROCEED TURNING LEFT INTO EZIMBUZINI TAXI RANK OR PROCEED JOINING OLD SOUTH COAST ROAD, RIGHT INTO SOUTH COAST ROAD, PROCEED TO RANK 101/50.

5.4. FROM MANGOSUTHU HIGHWAY TURN LEFT INTO OFF RAMP "TO MSHIYENI HOSPITAL AND TURNING LEFT INTO AN ONRAMP TO MANGOSUTHU HIGHWAY INTO SOUTH COAST ROAD AND PROCEED TO THE M4 (INKOSI ALBERT LUTHULI FREEWAY). LEFT INTO MOORE ROAD OFF RAMP INTO WARWICK AVENUE, RIGHT INTO ALICE STREET, RIGHT INTO MARKET ROAD AND PROCEED TO RANK 101/50 ON MARKET ROAD.

ALTERNATIVE

5.5. FROM M4 RIGHT INTO WEST STREET INTO POINT ROAD. RIGHT "INTO BAY TERRACE. RIGHT INTO STANGER STREET. LEFT INTO ORDNANCE ROAD, INTO LEOPARD STREET, INTO WARWICK AVENUE, RIGHT INTO ALICE STREET, RIGHT INTO MARKET ROAD AND PROCEED TO RANK 101/50 ON MARKET ROAD AND RETURN SUBSTANTIALLY ALONG THE SAME ROUTE IN REVERSE.

5.6. FROM M4 LEFT INTO MOORE ROAD OFF RAMP INTO WARWICK "AVENUE, RIGHT INTO ALICE STREET, RIGHT INTO GREYSTREET, RIGHT INTO QUEEN STREET AND PROCEED TO RANK ON QUEEN OUTSIDE THE CATHEDRAL, RANK 101 AND RETURN SUBSTANTIALLY ALONG THE SAME ROUTE IN REVERSE

2)

4)

6)

8)

10)



GAZETTE

LGKZNG33-2022-NOV

REGION: ALL

Gazette Number: LGKZNG33-2022-NOV

Existing Licence Holder Address:

1 X 15 (SEATED) + 0 (STANDING)

Operating Licence Number: LGKZN0403001987

Applicant Address:

PIETERMARITZBURG

P O BOX 22434 MAYORS WALK

NOT APPLICABLE

3208

Application Number: APP0147016 1)

Applicant: XR MSIMANG 3) ID NO. 6604015436085

Association: IMBALI UNIT 13 AND 15 TAXI ASSOCIATION

Existing Licence Holder: NOT APPLICABLE 5)

ID NO. NOT APPLICABLE

Type of application: NEW OPERATING LICENCE 7)

Vehicle Type: MINIBUS 9)

Region: UMGUNGUNDLOVU 11)

22069J22068T00052431 - CHARTER SERVICE

FROM IMBALI 13 AND 13 TAXI RANK TO POINT WITHIN THE PROVINCE OF KZN ONLY. NO PICKING UP OR SETTING DOWN OF PASSENGERS EN ROUTE.

12.2 22069J22068T00052428 - IMBALI 13 & 15 TO PIETERMARITZBURG

12.1

INBOUND: FROM EKUTHULENI ROAD TERMINUS (KPE0195) TO SLATTER STREET TAXI TERMINAL (KPC0023).

FROM: EKUTHULENI, SAMELA, PHEZULU, NOZULU, SAMELA, EKUTHULENI, ROUTE9, WILLOWFONTEIN, F.J. SITHOLE, SUTHERLAND, MOSES MABHIDA (EDENDALE), LANGALIBALELE (LONGMARKET), RETIEF, PIETERMARITZ, SLATTER STREET.

OUTBOUND: FROM SLATTER STREET TAXI TERMINAL (KPC0023) TO EKUTHULENI ROAD TERMINUS (KPE0195).

FROM: PIETERMARITZ, PINE, MOSES MABHIDA (EDENDALE), SUTHERLAND, F.J. SITHOLE, WILLOWFONTEIN, ROUTE 9, EKUTHULENI.

ALTERNATE ROUTINGS

OUTBOUND

A. FROM PIETERMARITZ, WEST STREET BUS / TAXI STATION, WEST, JABU NDLOVU (LOOP), MOSES MABHIDA (EDENDALE), SUTHERLAND, F.J. SITHOLE, WILLOWFONTEIN ROUTE 9, EKUTHULENI.
B. FROM .PIETERMARITZ, WEST STREET BUS / TAXI STATION, WEST, BURGER, MOSES MABHIDA (EDENDALE), SUTHERLAND, F.J. SITHOLE, WILLOWFONTEIN, ROUTE 9, EKUTHULENI.
C. FROM PIETERMARITZ, WEST STREET BUS / TAXI STATION, WEST, PRINCE ALFRED, CAMPSDRIFT, MOSES MABHIDA (EDENDALE), SUTHERLAND, F.J. SITHOLE, WILLOWFONTEIN, ROUTE 9, EKUTHULENI.

12.3 22069J22068T00052426 - IMBALI TO PIETERMARITZBURG

PHASE 4

PHEZULU / NOZULU ROAD TERMINUS (KPE0006) TO SLATTER STREET TAXI TERMINAL (KPC0023).

FROM PHEZULU, N30, UNNAMED ROAD, N20, RETURN N30, PHEZULU, NOZULU, WILLOWFONTEIN, F.J. SITHOLE, SUTHERLAND, MOSES MABHIDA (EDENDALE), LANGALIBALELE (LONGMARKET), RETIEF, PIETERMARITZ, SLATTER STREET TAXI TERMINAL.

SLATTER STREET TAXI TERMINAL (KPC0023) TO PHEZULU / NOZULU ROAD TERMINUS. (KPE0006)

FROM SLATTER STREET, PIETERMARITZ, PINE, MOSES MABHIDA (EDENDALE), SUTHERLAND, F.J. SITHOLE, WILLOWFONTEIN, NOZULU, PHEZULU

ALTERNATE ROUTINGS

OUTBOUND.

A. PIETERMARITZ, WEST STREET BUS / TAXI STATION, WEST, JABU NDLOVU (LOOP), MOSES MABHIDA (EDENDALE), SUTHERLAND, F.J. SITHOLE, WILLOWFONTEIN, ROUTE 9, ROUTE 6, N30, UNNAMED, N30, PHEZULU.

B. PIETERMARITZ, WEST STREET BUS / TAXI STATION, WEST, BURGER, MOSES MABHIDA (EDENDALE), SUTHERLAND, F.J. SITHOLE, WILLOWFONTEIN, ROUTE 9, ROUTE 6, N30, UNNAMED, PHEZULU.

C. PIETERMARITZ, WEST STREET BUS / TAXI STATION, WEST, PRINCE ALFRED, CAMPSDRIFT, MOSES MABHIDA (EDENDALE), SUTHERLAND, F.J. SITHOLE, WILLOWFONTEIN, ROUTE 9, ROUTE 6, N30, UNNAMED, N30, PHEZULU.



LGKZNG33-2022-NOV

REGION: ALL

12.4 22069J22068T00052427 - IMBALI 13 & 15 TO PIETERMARITZBURG

STOCKS PHASE 2.3 & 4

INBOUND: FROM PHEZULU / NOZULU ROAD TERMINUS (KPE0006) TO SLATTER STREET TAXI TERMINAL (KPC0023).

FROM: PHEZULU. N42, UNNAMED ROAD, UNNAMED ROAD, RETURN UNNAMEND ROAD, N43, PHEZULU, NOZULU, WILLOFONTEIN F.J. SITHOLE. SUTHERLAND, MOSES MABHIDA (EDENDALE), LANGALIBALELE (LONGMARKET), RETIEF, PIÉTERMARITZ, SLATTÉR STREET.

OUTBOUND: FROM SLATTER STREET TAXI TERMINAL (KPC0023) TO PHEZULU / NOZULU ROAD TERMINUS(KPE0006)

FROM: PIETERMARITZ, PINE, MOSES MABHIDA (EDENDALE), SUTHERLAND, F.J. SITHOLE, WILLOWFONTEIN, NOZULU, PHEZULU.

ALTERNATE ROUTINGS

A. OUTBOUND FROM: PIETERMARITZ, WEST STREET BUS / TAXI STRATION, WEST, JABU NDLOVU (LOOP), MOSES MABHIDA (EDENDALE), SUTHERLAND, F.J. SITHOLE, WILLOWFONTEIN, NOZULU.

B. FROM: PIETERMARITZ, WEST STREET BUS/TAXI STATION, BURGER, MOSES MABHIDA (EDENDALE), SUTHERLAND, F. J. SITHOLE, WILLOWFONTEIN, NOZULU.

C. FROM: PIETERMARITZ, WEST STREET BUS/TAXI STATION, WEST, PRINCE ALFRED, CAMPSDRIFT, MOSES MABHIDA (EDENDALE), SUTHERLAND, F.J. SITHOLE, WILLOWFONTEIN, NOZULU.

12.5 22069J22068T00052429 - IMBALI 13 & 15 TO PIETERMARITZBURG

4. UNIT 15

4. UNIT 15
INBOUND: FROM EKUTHULENI ROAD TERMINUS (KPE0195) TO SLATTER STREET TAXI TERMINAL (KPC0023).
ROUTE: EKUTHULENI, NGCWE, HLOMUKA, NGCWE, EKUTHULENI, ROUTE 9, Q7,Q5,Q4, CEDAR, RETURN CEDAR, YELLOWOOD, CEDAR, Q7, ROUTE 9,
WILLOFONTEIN, F.J. SITHOLE, SUTHERLAND, MOSES MABHIDA (EDENDALE), LANGALIBALELE (LONGMARKET), RETIEF, PIETERMARITZ, SLATTER

OUTBOUND: FROM SLATTER STREET TAXI TERMINAL (KPC0023) TO EKUTHULENI ROAD TERMINUS (KPE0195) ROUTE: PIETERMARITZ, PINE, MOSES MABHIDA (EDENDALE), SUTHERLAND, F.J. SITHOLE, WILLOWFONTEIN, ROUTE9, EKUTHULENI.

ALTERNATE ROUTINGS

OUTBOUND:

A. PIETERMARITZ, WEST STREET BUS / TAXI STATION, WEST, JABU NDLOVU (LOOP), MOSES MABHIDA (EDENDALE), SUTHERLAND, F.J. SITHOLE, WILLOWFONTEIN, ROUTE 9, EKUTHULENI.

B. PIETERMARITZ, WEST STREET BUS/TAXI STATION, WEST, BURGER, MOSES MABHIDA (EDENDALE), SUTHERLAND, F.J. SITHOLE, WILLOWFONTEIN, B. FIETERMANITZ, WEST STREET BUS/TAXI STATION, WEST, PRINCE ALFRED, CAMPSDRIFT, MOSES MABHIDA (EDENDALE), SUTHERLAND, F.J. C. PIETERMARITZ, WEST STREET BUS/TAXI STATION, WEST, PRINCE ALFRED, CAMPSDRIFT, MOSES MABHIDA (EDENDALE), SUTHERLAND, F.J.

SITHOLE, WILLOWFONTEIN, ROUTE9, EKUTHULENI.

12.6 22069J22068T00052430 - IMBALI 13 & 15 TO PIETERMARITZBURG

5. SHAYAMOYA INBOUND: FROM PHEZULU / NOZULU ROAD TERMINUS (KPE0006) TO SLATTER STREET TAXI TERMINAL (KPC0023). ROUTE: PHEZULU, N30, SIWELA, N33, N31 PHEZULU, NOZULU, WILLOWFONTEIN, F.J. SITHOLE, SUTHERLAND, EDENDALE, LONGMARKET, RETIEF, PIETERMARITZ, SLATTER

OUTBOUND: FROM SLATTER STREET TAXI TERMINAL (KPC0023) TO PHEZULU / NOZULU ROAD TERMINUS (KPE0006). ROUTE: PIETERMARITZ, PINE, MOSES MABHIDA (EDENDALE), SÚTHERLAND, F.J. SITHOLE, WILLOWFONTEÍN, NOZUĹU.

ALTERNATE ROUTINGS.

OUTBOUND

A. PIETERMARITZ, WEST STREET BUS / TAXI STATION, WEST, JABU NDLOVU (LOOP), MOSES MABHIDA (EDENDALE), SUTHERLAND, F.J. SITHOLE,

WILLOFONTEIN, NOZULU.

B. PIETERMARITZ, WEST STREET BUS / TAXI STATION, WEST, PRINCE ALFRED, CAMSDRIFT, MOESES MABHIDA (EDENDALE), SUTHERLAND, F.J. SITHOLE, WILLOWFONTEIN, NOZULU.

C. PIETERMARITZ, WEST STREET BUS / TAXI STATION, WEST, PRINCE ALFRED, CAMPSDRIFT, MOSES MABHIDA (EDENDALE), SUTHERLAND, F.J. SITHOLE, WILLOFONTEIN, NOZULU.



LGKZNG33-2022-NOV

REGION: ALL

Operating Licence Number: LGKZN0403002115

Application Number: APP0147032 1)

3) Applicant: NN MOTSETSE ID NO. 8108100612087

Association: GRANGE AND WESTGATE TAXI ASSOCIATION

Existing Licence Holder: DN MNCWABE 5)

ID NO. 6305235317085

Gazette Number: LGKZNG33-2022-NOV 2)

4) Applicant Address: . CLODAGH ROAD FAIRMEADE **PIETERMARITZBURG** 3201

Existing Licence Holder Address: 6) 400 MPINGIZANE ROAD

BUFFER STRIP PIETERMARITZBURG 3201

Type of application: DECEASED TRANSFER AND NEW OPERATING 7) LICENCE

11)

9) Vehicle Type: MINIBUS TAXI Region: UMGUNGUNDLOVU

10)

1 X 9-16 (SEATED) + 0 (STANDING)

22069M22068T00049291 - GRANGE / WESTGATE TO CITY TERMINAL - PMB 12.1

> FROM GRANGE TERMINUS OFF WHITE AND TURNBULL ROAD INTO WHITE ROAD, RIGHT INTO JORDAN ROAD, RIGHT INTO CORBETT, LEFT INTO JEFFRIES ROAD, LEFT INTO WHITE ROAD, RIGHT INTO TRELAWNEY ROAD, LEFT INTO RICHMOND ROAD, INTO ALEXANDRA ROAD, LEFT INTO COLLEGE ROAD, INTO WEST STREET, RIGHT INTO LONGMARKET STREET, LEFT INTO RETIEF STREET, LEFT INTO CHURCH STREET, LEFT INTO OLD MARKET STREET TO CITY TERMINUS.

8)

FROM CITY TERMINUS INTO CEMMERICIAL ROAD, RIGHT INTO LOOP STREET, LEFT INTO WEST STREET, INTO COLLEGE, RIGHT INTO ALEXANDRA ROAD, INTO RICHMOND ROAD, RIGHT INTO TRELAWNEY ROAD, RIGHT INTO WHITE ROAD TO GRANGE TERMINUS.

22069M22068T00049293 - GRANGE TERMINUS TO CITY TERMINUS (PMB) VIA CAMPS DRIFT 12.2

FROM GRANGE TERMINUS AT WHITE ROAD / TURNBULL ROAD, INTO WHITE ROAD, LEFT INTO HARTFORD ROAD, RIGHT INTO SLANGSPRUIT ROAD, INTO PENTRITCH ROAD, LEFT INTO CAMPS DRIFT ROAD, LEFT INTO BARNSLEY RETURN TO CAMPS DRIFT, RIGHT INTO EDENDALE ROAD, RIGHT INTO LONGMARKET STREET, LEFT TO RETIEF STREET, LEFT INTO PIETERMARITZ STREET, LEFT INTO BOSHOFF STREET, RIGHT INTO CHURCH STREET, LEFT INTO OLD MARKET ROAD TO CITY TERMINUS.

FROM CITY TERMINUS INTO COMMERCIAL ROAD, RIGHT INTO LOOP STREET, LEFT INTO EDENDALE, LEFT INTO CAMPS DRIFT ROAD, RIGHT INTO BARNSLEY ROAD, RETURN TO CAMPS DRIFT ROAD, RIGHT INTO PENTRITCH ROAD INTO SLANGSPRUIT, LEFT INTO HARTFORD, RIGHT INTO WHITE ROAD TO TERMINUS AT WHITE / TURNBULL ROAD.

TO WHITE ROAD, LEFT INTO HARTFORD ROAD, RIGHT INTO SLANGSPRUIT ROAD, INTO PENTRITCH ROAD, LEFT INTO CAMPS DRIFT ROAD. LEFT INTO BARNSLEY RETURN TO CAMPS DRIFT, RIGHT INTO EDENDALE ROAD, RIGHT INTO LONGMARKET STREET, LEFT TO RITIEF STREET, LEFT INTO PIETERMARITZ STREET, LEFT INTO BOSHOFF STREET, RIGHT INTO CHURCH STREET, LEFT INTO OLD MARKET ROAD TO CITY TERMINUS.

FROM CITY TERMINUS INTO COMMERCIAL ROAD, RIGHT INTO LOOP STREET, LEFT INTO EDENDALE, LEFT INTO CAMPS DRIFT ROAD, RIGHT INTO BARNSLEY ROAD, RETURN TO CAMPS DRIFT ROAD, RIGHT INTO PENTRITCH ROAD INTO SLANGSPRUIT, LEFT INTO HARTFORD, RIGHT INTO WHITE ROAD TO TERMINUS AT WHITE / TURNBULL ROAD.

12.3 22068O22068T00049294 - NAPIERVILLE TO CITY TERMINUS PMB (VIA EDENDALE ROAD)

FROM TERMINUS AT NEW PRISON PMB INTO EUGENE MARAIS ROAD, LEFT INTO ROY CAMPBELL DR, LEFT INTO LANGENHOVEN ROAD, RIGHT INTO ARUM ROAD, RIGHT INTO ROY CAMPBELL DR, RIGHT INTO EUGENE MARAIS ROAD, RIGHT INTO SHERWOOD ROAD, RIGHT INTO DEVONSHIRE ROAD, LEFT INTO EDENDALE ROAD, RIGHT INTO LONGMARKET STREET, LEFT INTO RETIEF STREET, LEFT INTO CHURCH STREET, LEFT INTO OLD MARKET TO CITY TERMINUS.

FROM CITY TERMINUS INTO COMMERCIAL ROAD. RIGHT INTO LOOP STREET, LEFT INTO EDENDALE ROAD. RIGHT INTO DEVONSHIRE, INTO EUGENE MARAIS TO TERMINUS AT NEW PRISON PMB.

12.4 22069M22069M00052173 - NAPIERVILLE TO CITY TERMINUS (VIA MAYOR'S WALK).

INBOUND ROUTE: FROM TERMINUS AT NEW PRISON PMB INTO EUGENE MARAIS ROAD, LEFT INTO ROY CAMPBELL DR, LEFT INTO LANGENHOVEN ROAD, RIGHT INTO ARUM ROAD LEFT INTO ROY CAMPBELL DR, LEFT INTO NEVILLE ROAD, RIGHT INTO NIENABER ROAD, LEFT INTO NEVILLE ROAD, LEFT INTO GARDENS ROAD, RIGHT INTO BEVERLEY ROAD, RIGHT INTO LAFFAN ROAD, LEFT INTO NEVILLE ROAD, RIGHT INTO MAYOR'S WALK, INTO BERG STREET, RIGHT INTO RETIEF STREET, RIGHT INTO PIETERMARITZ STREET, LEFT INTO BOSHOFF, RIGHT INTO CHURCH STREET, LEFT INTO MARKET TO CITY TERMINUS.

OUTBOUND ROUTE:

FROM CITY TERMINUS INTO COMMERCIAL ROAD, RIGHT INTO LOOP STREET LEFT INTO EDENDALE ROAD, RIGHT INTO DEVONSHIRE ROAD, INTO EUGENE MARAIS ROAD TO TERMINUS AT NEW PRISON PMB

22069M22069M00052174 - 5. SLANGSPRUIT TO CITY TERMINUS (PMB). 12.5

INBOUND ROUTE:FROM SLANGSPRUIT TERMINUS AT MATHUNGA ROAD, INTO SLANGSPRUIT ROAD, INTO BAKEWELL ROAD, LEFT INTO TURNBULL ROAD, INTO WHITE ROAD, TO GRANGE SCHOOL, RETURN TO TURNBULL ROAD, RIGHT INTO BAKEWELL ROAD, RIGHT INTO SLANGSPRUIT ROAD, INTO PENTRICH ROAD LEFT INTO CAMPS DRIFT ROAD, RIGHT INTO EDENDALE, RIGHT INTO LONGMARKET STREET, LEFT INTO RETIEF STREET, LEFT INTO CHURCH STREET, LEFT INTO OLD MARKET ROAD TO CITY TERMINUS.

OUTBOUND ROUTE: FROM CITY TERMINUS INTO COMMERCIAL ROAD, RIGHT INTO LOOP STREET, LEFT INTO EDENDALE ROAD, LEFT INTO CAMPS DRIFT ROAD, RIGHT INTO PENTRICH ROAD, INTO SLANGSPRUIT ROAD, LEFT INTO BAKEWELL, INTO TURNBULL ROAD, INTO WHITE ROAD, TO GRANGE SCHOOL RETURN TO TURNBULL ROAD, INTO BAKEWELL INTO SLANGSPRUIT ROAD TO TERMINUS AT MATHUNGA ROAD.

22069M22069M00052175 - 6. RICHMOND CREST TO CITY TERMINUS (PMB). 12.6

INBOUND ROUTE: FROM SOUTHGATE SHOPPING CENTRE / RICHMOND ROAD, INTO ALEXANDRA ROAD, LEFT INTO COLLEGE ROAD, INTO WEST STREET, RIGHT INTO LONGMARKET STREET, LEFT AT RETIEF STREET, LEFT INTO CHURCH STREET, LEFT INTO OLD MARKET ROAD TO CITY TERMINUS.

OUTBOUND ROUTE: FROM CITY TERMINUS INTO COMMERCIAL ROAD, RIGHT INTO LOOP STREET LEFT INTO WEST STREET, INTO COLLEGE ROAD, RIGHT INTO ALEXANDRA ROAD, INTO RICHMOND ROAD TO CORNER MURRAY ROAD AND RETURN TO SOUTHGATE SHOPPING CENTRE / RICHMOND ROAD TERMINUS



LGKZNG33-2022-NOV

REGION: ALL

Operating Licence Number: LGKZN0403002921

Application Number: APP0147042 1)

3) Applicant: BP MAKHAYE ID NO. 5407285366086

Association: PATA TAXI ASSOCIATION

Gazette Number: LGKZNG33-2022-NOV 2)

4) Applicant Address: . 70 MTALIYANE KWAPATA H

3201

Existing Licence Holder: NOT APPLICABLE **ID NO.** NOT APPLICABLE 5)

Existing Licence Holder Address: 6)

NOT APPLICABLE

Type of application: NEW OPERATING LICENCE 7)

Vehicle Type: MINIBUS TAXI 9)

1 X 9-16 (SEATED) + 0 (STANDING) 10)

Region: UMGUNGUNDLOVU 11)

12.1 22068T22068T00052500 - MALUKAZI.

INBOUND: FROM PATA TAXI TERMINAL/S1 (KPE0153) TO PIETERMARITZ:BOURKE-SLATTER (KPC0018)
ROUTE: POLITIQUE, V680, V686, RETURN V686, V680 (TO BRIDGE), RETURN V680, POLITIQUE, H1, RETURN H1, POLITIQUE, MOUNTPATRIDGE, ROUTE
13, MR7,MOSES MABHIDA (EDENDALE),LANGALIBALELE(LONGMARKET),RETIEF,PIETERMARITZ,SLATTER STREET.

8)

OUTBOUND: FROM PIETERMARITZ:BOURKE-SLATTER(KPC0018) TO PATATAXITERMINAL/S1 (KPE0153)
ROUTE: PIETERMARITZ,PINE,MOSES MABHIDA(EDENDALE),MR7,ROUTE13, MOUNT PATRIDGE, POLITIQUE, V680 (TO BRIDGE)RETURN V680, V686, RETURN V686, V680, POLITIQUE, H1,POLITIQUE.

ALTERNATIVE ROUTINGS

OUTBOUND

APIETERMARITZ, WEST STREET BUS/TAXI STATION, WEST, LOOP, MOSES MABHIDA (EDENDALE), MR7, ROUTE 13, MOUNT PATRIDGE, POLITIQUE, V680 (TO BRIDGE) RETURN V680, V686, RETURN V686, V680, POLITIQUE, H1, RETURN H1, POLITIQUE
B.PIETERMARITZ, WEST STREET BUS/TAXI STATION, WEST, BURGER, MOSES MABHIDA (EDENDALE), MR7, ROUTE 13, MOUNT PATRIDGE, POLITIQUE, V680 (TO BRIDGE) RETURN V680, V686, RETURN V680, V680, POLITIQUE, H1, RETURN H1, POLITIQUE
C.PIETERMARITZ, WESTSTREET/TAXISTATION, WEST, PRINCE ALFRED, CAMPSDRIFT, MOSES MABHIDA (EDENDALE), MR7, ROUTE 13, MOUNT PARTRIDGE, POLITIQUE, V680 (TO BRIDGE), RETURN V680, V686, RETURN V686, V680, POLITIQUE, H1 RETURN H1, POLITIQUE.

RESTRICTIONS: ALONG ROUTE 13, ONLY OFF-LOADING OF PASSENGERS IS PERMITTED. THE LOADING OF PASSENGERS ALONG THIS SECTION OF THE ROUTE IS

NOT PERMITTED. SPECIAL CONDITIONS:

NONE

12.2

DISPUTES AGAINST PATA TAXI ASSOCIATION BY DAMBUZA TAXI ASSOCIATION.

22068T22068T00052496 - FLATS

INBOUND: FROM PATA TAXI TERMINAL/S1 (KPE0153) TO PIETERMARTZ: BOURKE-SLATTER (KPC0018)
ROUTE: POLITIQUE, S1, S18, S18, S108, RETURN S18, S1, POLITIQUE, MOUNT PATRIDGE, ROUTE 13, MR7, MOSES MABHIDA (EDENDALE), LANGALIBALELE
(LONGMARKET), RETIEF, PIETERMARITZ, SLATTER STREET.

OUTBOUND: FROM PIETERMARITZ, BOURKE-SLATTER (KPC0018) TO PATA TAXI TERMINAL/S (KPE0153) ROUTE: PIETERMARITZ, PINE, MOSES MABHIDA (EDENDALE) MR7, ROUTE 13, MOUNT PARTRIDGE, POLITIQUE.

ALTERNATIVE ROUTING
OUTBOUND
A: PIETERMARITZ, WEST STREET BUS/TAXISTATION, WEST, LOOP.MOSES MABHIDA (EDENDALE), MR7, ROUTE13, MOUNT PARTRIDGE, POLITIQUE
B: PIETERMARITZ, WEST STREET BUS/TAXI STATION, WEST, BURGER, MOSES MABHIDA (EDENDALE), MR7, ROUTE 13, MOUNT PARTRIDGE, POLITIQUE
C: PIETERMARITZ, WEST STREET BUS/TAXI STATION, WEST, PRINCE ALFRED, CAMPSDRIFT, MOSES MABHIDA (EDENDALE), MR7, ROUTE13, MOUNT
PARTRIDGE POLITIQUE C:PIETEHMADILL, PARTRIDGE, POLITIQUE.

RESTRICTION: ALONG ROUTE 13, ONLY OFF-LOADING OF PASSENGERS IS PERMITTED. THE LOADING OF PASSENGERS ALONG THIS SECTION OF THE ROUTE IS NOT PERMITTED.

SPECIAL CONDITIONS

DISPUTES AGAINST PATA TAXI ASSOCIATION BY AZALEA TAXI ASSOCIATION.



1) **Application Number:** APP0147045

Applicant: TC DUBAZANE 3)

ID NO. 9006230412080 Association: KLIPRIVER TAXI ASSOCIATION

Existing Licence Holder: TF MAKHUBEDU 5)

ID NO. 8404120734088

Type of application: NORMAL TRANSFER 7)

Vehicle Type: MINIBUS 9) Region: UTHUKELA

2202DH2202DH00051139 - LYELL STREET TO PROVINCIAL HOSPITAL. 12.1

FROM LYELL STREET TAXI RANK, TURN LEFT INTO QUEEN STREET, TURN LEFT INTO KEATE STREET, TURN RIGHT INTO PORT ROAD, OR FROM LYELL STREET, TURN LEFT INTO QUEEN STREET, TURN LEFT INTO LYELL STREET, TURN RIGHT INTO KING STREET INTO PORT ROAD, TURN LEFT INTO CARBINEER ROAD, TURN RIGHT INTO MALCOLM ROAD, TURN LEFT INTO PROVINCIAL HOSPITAL TAXI RANK.

2)

4)

11)

FROM PORT ROAD INTO HARRISMITH ROAD, TURN LEFT INTO HOSPITAL ROAD TURN LEFT INTO MALCOLM ROAD, RIGHT INTO PROVINCIAL HOSPITAL TAXI RANK.

FROM PROVINCIAL HOSPITAL TAXI RANK, TURN LEFT INTO MALCOLM ROAD, TURN RIGHT INTO CARBINEER ROAD, INTO PORT ROAD, OR PROVINCIAL HOSPITAL TAXI RANK, TURN LEFT INTO MALCOLM ROAD, INTO HOSPITAL ROAD, TURN RIGHT INTO HARRISMITH INTO PORT ROAD INTO KING STREET, TURN LEFT INTO LYELL STREET, TURN RIGHT INTO LYELL STREET TAXI RANK IN LADYSMITH.

12.2 2202DI2202DH00051075 - STEADVILLE TO LADYSMITH / LYELL STREET TAXI RANK

INBOUND

FROM STEADVILLE TAXI RANK AT MADIBA STREET, JOIN CEMETRY ROAD, TURN LEFT TO ILIING ROAD, OFF AND LOAD PASSENGERS, TURN RIGHT TO ALFRED STREET, TURN LEFT TO CRAWSHAW ROAD, JOIN LYELL STREET, TURN LEFT TO LYELL STREET TAXI RANK.

FROM LYELL STREET TAXI RANK, TURN LEFT TO QUEEN STREET, TURN RIGHT TO LYELL STREET, JOIN CRAWSHAW ROAD, TURN RIGHT TO ALFRED STREET, TURN LEFT TO ILLING ROAD, OFF LOAD AND LOAD PASSENGERS, TURN RIGHT TO CEMETERY ROAD, JOIN MADIBA ROAD AT STEADVILLE TAXI RANK.

12.3 2202DI2202DH00051076 - STEADVILLE TO PIETERS INDUSTRIAL AREA.

> FROM STEADVILLE TAXI RANK, JOIN MADIBA ROAD, TURN LEFT TO TSAKANE ROAD, TURN RIGHT TO PIETERS ROAD, AND PROCEED TO PIETERS INDUSTRIAL AREA, RETURN USING THE SAME ROUTE

LGKZNG33-2022-NOV

REGION: ALL

1893 SIKHOSANE PLACE 6)

Existing Licence Holder Address: 6 REICHER STREET LADYSMITH

Applicant Address:

STEADVILLE

8) Operating Licence Number: LGKZN0303001390

Gazette Number: LGKZNG33-2022-NOV

1 X 15 (SEATED) + 0 (STANDING) 10)



LGKZNG33-2022-NOV

REGION: ALL

Operating Licence Number: LGKZN0103000034

Application Number: APP0147062

Applicant: NM SIKHOSANA 3)

ID NO. 6211150287081 Association: OSIZWENI TAXI ASSOCIATION

2) Gazette Number: LGKZNG33-2022-NOV

4) Applicant Address: O BOX 80043 OSIZWENI

2952

Existing Licence Holder: NOT APPLICABLE **ID NO.** NOT APPLICABLE 5)

Existing Licence Holder Address: 6)

NOT APPLICABLE

Type of application: NEW OPERATING LICENCE 7)

Vehicle Type: MINIBUS 9)

8)

1 X 15 (SEATED) + 0 (STANDING) 10)

Region: AMAJUBA 11)

2202BS2100F500050319 - OSIZWENI TO NEWCASTLE

FROM SECTION C OSIZWENI (BOB?S SHOPPING COMPLEX).

ROUTES

12.1

(A) TURN LEFT TO KHUZANI SHOPPING COMPLEX ON THE INTERSECTION TURN LEFT TO MSOMI, PROCEED AND TURN RIGHT TO MAKHANYA ROAD, PROCEED TILL INTERSECTION AND TURN RIGHT TO FIVE STAR SHOPPING CENTRE, TURN LEFT TO XOLANI HIGH SCHOOL ROAD, PROCEED TILL INTERSECTION AND TURN RIGHT TO EMPOMPINI CENTRE THEN TURN LEFT TO (R34) NEWCASTLE ROAD.

(B) TURN RIGHT TO LONG HOMES AREA, PROCEED AND TURN LEFT TO TOP RANK, PROCEED UNTIL VALLEY CAFÉ INTERSECTION AND TURN RIGHT TO POLICE STATION ROAD AND ON THE INTERSECTION TURN LEFT TO WARD SIX, ZAMAZAMA, PROCEED TILL MAKHASANA INTERSECTION AND TURN RIGHT, PROCEED AND TURN LEFT TO EMPOMPINI, TURN LEFT TO (R34) NEWCASTLE ROAD.

(C) PROCEED TO OSIZWENI HIGH SCHOOL TURN LEFT AND TURN RIGHT TO TOP RANK, PROCEED TILL VALLEY CAFÉ INTERSECTION, PROCEED TILL EGAGASINI GENERAL DEALER, PHONE AND TURN LEFT TO EMPOMPINI

AREA AND TURN LEFT TO (R34) NEWCASTLE ROAD.

TO NEWCASTLE

A) PROCEED FROM MATHUKUSA INTERSECTION WITH (R34) NEWCASTLE ROAD TILL N11 (NATIONAL ROAD) TURN TO LEFT TO N11 THEN TURN RIGHT TO LADVSMITH ROAD, ALLEN STREET AND TURN LEFT TO KIRKLAND STREET TURN RIGHT TO VOORTREKKER ROAD AND TO NEWCASTLE TERMINUS

AND HEI UHN.
B) PROCEED FROM MATHUKUSA INTERSECTION WITH (R34) NEWCASTLE ROAD TILL INTERSECTION TURN RIGHT TO N11 (NATIONAL ROAD) AND
PROCEED TILL THE LEFT OFF-RAMP TO ALBERT WESSEL DRIVE AND PROCEED TO THE THIRD INTERSECTION AND TURN RIGHT TO LADYSMITH
ROAD, ALLEN STREET AND TURN LEFT TO EITHER MURCHISON OR KIRKLAND STREET, TURN RIGHT TO VOORTREKKER ROAD TO NEWCASTLE
TERMINUS AND RETURN ALONG THE REVERSE ROUTE TO OSIZWENI.
CONDITIONS: NO PICKING UP OR DROPPING OFF ON THE R34 AND N11

Closing times for ORDINARY WEEKLY CONTROL KWAZULU-NATAL PROVINCIAL GAZETTE

The closing time is **15:00** sharp on the following days:

08 December, Thursday for the issue of Thursday 15 December 2022 14 December, Wednesday for the issue of Thursday 22 December 2022 21 December, Wednesday for the issue of Thursday 29 December 2022 28 December, Wednesday for the issue of Thursday 05 January 2023 05 January, Thursday for the issue of Thursday 12 January 2023 12 January, Thursday for the issue of Thursday 19 January 2023 19 January, Thursday for the issue of Thursday 26 January 2023 26 January, Thursday for the issue of Thursday 02 February 2023 02 February, Thursday for the issue of Thursday 09 February 2023 09 February, Thursday for the issue of Thursday 16 February 2023 16 February, Thursday for the issue of Thursday 23 February 2023 23 February, Thursday for the issue of Thursday 02 March 2023 02 March, Thursday for the issue of Thursday 09 March 2023 09 March, Thursday for the issue of Thursday 16 March 2023 15 March, Wednesday for the issue of Thursday 23 March 2023 23 March, Thursday for the issue of Thursday 30 March 2023 30 March, Thursday for the issue of Thursday 06 April 2023 04 April, Tuesday for the issue of Thursday 13 April 2023 13 April, Thursday for the issue of Thursday 20 April 2023 20 April, Thursday for the issue of Thursday 27 April 2023 25 April, Tuesday for the issue of Thursday 04 May 2023 04 May, Thursday for the issue of Thursday 11 May 2023 11 May, Thursday for the issue of Thursday 18 May 2023 18 May, Thursday for the issue of Thursday 25 May 2023 25 May, Thursday for the issue of Thursday 01 June 2023 01 June, Thursday for the issue of Thursday 08 June 2023 08 June, Thursday for the issue of Thursday 15 June 2023 14 June, Wednesday for the issue of Thursday 22 June 2023 22 June, Thursday for the issue of Thursday 29 June 2023 29 June, Thursday for the issue of Thursday 06 July 2023 06 July, Thursday for the issue of Thursday 13 July 2023 13 July, Thursday, for the issue of Thursday 20 July 2023 20 July, Thursday for the issue of Thursday 27 July 2023 27 July, Thursday for the issue of Thursday 03 August 2023 02 August, Wednesday for the issue of Thursday 10 August 2023 10 August, Thursday for the issue of Thursday 17 August 2023 17 August, Thursday for the issue of Thursday 24 August 2023 24 August, Thursday for the issue of Thursday 31 August 2023 31 August, Thursday for the issue of Thursday 07 September 2023 07 September, Thursday for the issue of Thursday 14 September 2023 14 September, Thursday for the issue of Thursday 21 September 2023 20 September, Wednesday for the issue of Thursday 28 September 2023 28 September, Thursday for the issue of Thursday 05 October 2023 05 October, Thursday for the issue of Thursday 12 October 2023 12 October, Thursday for the issue of Thursday 19 October 2023 19 October, Thursday for the issue of Thursday 26 October 2023 26 October, Thursday for the issue of Thursday 02 November 2023

Printed by and obtainable from the Government Printer, Bosman Street, Private Bag X85, Pretoria, 0001.

Contact Centre Tel: 012-748 6200. eMail: info.egazette@gpw.gov.za

Publications: Tel: (012) 748 6053, 748 6061, 748 6065

02 November, Thursday for the issue of Thursday 09 November 2023 09 November, Thursday for the issue of Thursday 16 November 2023 16 November, Thursday for the issue of Thursday 23 November 2023 23 November, Thursday for the issue of Thursday 30 December 2023 30 November, Thursday for the issue of Thursday 07 December 2023 07 December, Thursday for the issue of Thursday 14 December 2023 14 December, Thursday for the issue of Thursday 21 December 2023 19 December, Tuesday for the issue of Thursday 28 December 2023