

KwaZulu-Natal Province KwaZulu-Natal Provinsie

ISIFUNDAZWE SAKWAZULU-NATALI


Provincial Gazette • Provinsiale Koerant • Igazethi Yesifundazwe

(Registered at the post office as a newspaper) • (As 'n nuusblad by die poskantoor geregistreer) (Irejistiwee njengephephandaba eposihhovisi)

Vol: 17

PIETERMARITZBURG 19 JANUARY 2023 19 JANUARIE 2023

No: 2500



IMPORTANT NOTICE:

THE GOVERNMENT PRINTING WORKS WILL NOT BE HELD RESPONSIBLE FOR ANY ERRORS THAT MIGHT OCCUR DUE TO THE SUBMISSION OF INCOMPLETE / INCORRECT / ILLEGIBLE COPY.

NO FUTURE QUERIES WILL BE HANDLED IN CONNECTION WITH THE ABOVE.

Contents

No.		Gazette No.	Page No.
	PROVINCIAL NOTICES • PROVINSIALE KENNISGEWINGS		
403	Road Carrier Permits: KwaZulu-Natal	2500	3

PROVINCIAL NOTICES • PROVINSIALE KENNISGEWINGS

PROVINCIAL NOTICE 403 OF 2023

		transport Department: Transport Province of KwaZulu-Natal		GAZETTE LGKZNG38-2022-DEC REGION: ALL
1)	Application Nur	nber: APP0046656	2)	Gazette Number: LGKZNG38-2022-DEC
3)	Applicant: B KH ID NO. 5203025	IUMALO	4)	Applicant Address: P.O. BOX 10034 ULUNDI
5)	Existing Licenc ID NO. NOT APP	e Holder: NOT APPLICABLE PLICABLE	6)	3838 Existing Licence Holder Address: NOT APPLICABLE
7)	Type of applicat	tion: ADD AUTHORISATIONS/ROUTES	8)	Operating Licence Number: LGKZN0803000087
7) 9)	Vehicle Type: N		8) 10)	1 X 15 (SEATED) + 0 (STANDING)
9) 11)	Region: ZULUL/		10)	
12.1	KZPRERC27970 FROM ULUNDI F GUMEDE STREE LOADING AND C	30 - ULUNDI TO MABEDLANA (LOCAL) 2LAZA TAXI RANK TURN RIGHT TO JOIN PRINCESS MAGC	RN TO JOIN	
12.2	FROM ULUNDI F	G THE ROAD STRAIGHT AND PASS MAQHINGA HIGH SCH	IOOL TURN	S KING DINIZULU STRAIGHT TO MKHAZANE LOADING AND OFF- RIGHT TOWARDS GODLUMKHONTO PRIMARY SCHOOL AND TURN TURN BACK TO ULUNDI PLAZA TAXI RANK USING THE SAME
12.3	FROM ULUNDI F PASS UNIT C LC SECTION D AND	DADING AND OFF LOADING ALONG THE ROAD PASS, PRII D TURN LEFT TO JOIN DR. DENNIS MADIDE STREET PROC N RIGHT TO JON F.T MDLALOSE STREET LOADING AND (NCE DABUL	ET AND TURN LEFT JOIN KING ZWELITHINI STREET PROCEED AND AMANZI SCHOOL TURN RIGHT TO JOIN KING SHAKA STREET TO D EMTHONJANENI STREET LOADING AND OFF LOADING ALONG IG ALONG THE ROAD. TURN BACK TO ULUNDI PLAZA TAXI RANK
12.4	FROM ULUNDI F		URN RIGHT	JRN RIGHT TO JOIN KING DINIZULU ROAD LOADING AND OFF TO JOIN P702 LOADING AND OFF LOADING ALONG THE ROAD K USING THE SAME ROUTE.
12.5	FROM ULUNDI F JOIN P244\MAYI PROCEED TO K LOADING ALON	WANE-MASHONA JUNCTION TURN RIGHT WITH D1721 TO WAPHINDANGENE RESERVE LOADING AND OFF LOADIN	O NKONJEN G ALONG T	ET AND TURN RIGHT TO JOIN KING DINIZULU AND TURN LEFT TO I HOSPITAL LOADING AND OFF LOADING ALONG THE ROAD HE ROAD, PROCEED TO KWANGILAZI STORE LOADING AND OFF YA AND TURN RIGHT WITH P244 BACK TO ULUNDI PLAZA TAXI
12.6	FROM ULUNDI F	PROCEED TO MHLAHLANE RESERVE LOADING AND OF	F LOADING	T AND TURN RIGHT TO JOIN KING DINIZULU STREET AND TURN ALONG THE ROAD,PASS THWASANE HIGH SCHOOL PROCEED TO BACK TO ULUNDI PLAZA TAXI RANK USING THE SAME ROUTES.
12.7	FROM ULUNDI F RIGHT TO JOIN ROAD AND PRC ALONG THE RO LOMO RESERVE PROCEED WITH	P702 PROCEED AND PASS MASHONA, PASS ST FRANSIS ICEED TO XOLO LOADING AND OFF LOADING ALONG TH AD AND TURN LEFT TO XASANA RESERVE LOADING AND E LOADING AND OFF LOADING ALONG THE ROAD ,PROCI	6, PASS KW/ IE ROAD PF O OFF LOAD EED TO ISIF ING ALONG	T AND TURN RIGHT TO JOIN KING DINIZULU HIGHWAY AND TURN AVUTHELA RESERVE, LOADING AND OFF LOADING ALONG THE ROCEED TO ISPHIVA RESERVELOMO LOADING AND OFF LOADING ING ALONG THE ROAD.AND TURN BACK TO P702 PROCEED TO PHIVA RESERVE LOADING AND OFF LOADING ALONG THE ROAD THE ROAD AND PASS MTHUNZIWOXOLO SCHOOL PROCEED JNDI PLAZA TAXI RANK USING THE SAME ROUTE.
12.8	FROM ULUNDI F RIGHT TO JOIN RESERVE LOAD	P702 AND PROCEED TO NTANDAKUWELA RESERVE LOA	DING AND	T AND TURN RIGHT TO JOIN KING DINIZULU HIGHWAY, TURN OFF LOADING ALONG THE ROAD, PROCEED TO MANEKWANE INE RESERVE LOADING AND OFF LOADING AND OFF LOADING IE ROUTE.
12.9	FROM ULUNDI-F WITH P702 AND			ET AND TURN RIGHT TO JOIN KING DINIZULU AND TURN RIGHT NG THE ROAD, PASS WELA PRIMARY SCHOOL AND TURN BACK
12.10	FROM ULUNDI - JOIN KING MPA	NDE STREET, PASS KING MAGEBA PUBLIC SCHOOL AND		JRN LEFT TO JOIN KING ZWELITHINI ROAD, AND TURN RIGHT TO JLUNDI –PLAZA TAXI RANK WITH SAME ROUTE.
12.11	FROM ULUNDI - KING CETSHWA	69 - ULUNDI TO THOKOZA (LOCAL) PLAZA TAXI RANK TURN RIGHT TO JOIN PRINCESS MAG YO HIGHWAYP700 TURN RIGHT TOWARDS THENGISANG G THE ROAD PROCEED TO THOKOZA RESERVE AND RET	GAYE PRIM	EET, AND TURN LEFT TO JOIN KING DINIZULU, TURN LEFT TO JOIN ARY SCHOOL AND PASS THOKOZA STORE LOADING AND OFF WITH SAME ROUTE TO ULUNDI-PLAZA TAXI RANK.
12.12	FROM ULUNDI-F			T AND TURN LEFT TO JOIN KING DINIZULU AND TURN LEFT TO BACK TO JOIN P700 TOWARDS EZIHLABENI RESERVE AND BACK TO

1		transport		
Z		transport Department:		GAZETTE
1		Transport		LGKZNG38-2022-DEC
	ANNU SAME	Province of KwaZulu-Natal		REGION: ALL
12.13	FROM ULUNDI - NQUNQE PRIMA THE ROAD AND TURN BACK TO DINDI RESERVE LOADING ALONG LOADING ALONG	RY SCHOOL, PASS MLABA TRIBAL AUTH TURN BACK TO P700 TURN LEFT TO KWA P700, TURN LEFT TO NTABANKULU RESE WITH P700 LOADING AND OFF LOADING 3 THE ROAD AND TURN BACK TO P700 PI IFF LOADING ALONG THE ROAD AND TUR	PRINCESS MAGOGO AND TURN LEFT TO JOIN K DRITY SCHOOL, TURN LEFT TO NTILINGWE RES THUTHU, PROCEED TO NKONJANE LOADING A RVE LOADING AND OFF LOADING ALONG THE R ALONG THE ROAD, TURN RIGHT WITH D1702 TO GOEED AND PASS NHLUNGWANE HIGH SCHOO IN BACK TO P700 TURN RIGHT WITH D1733 TO N D AND TURN LEFT WITH HLUSHWANA PRIMARY JUTE.	SERVE LOADING AND OFF LOADING ALONG ND OFF LOADING ALONG THE ROAD ,AND OOAD. TURN BACK TO P700 PROCEED TO O NJOMELWANE RESERVE LOADING AND OFF OL TURN LEFT TO ZILULWANE RESERVE NOULWANE RESERVE LOADING AND OFF
12.14	FROM ULUNDI P LEFT TO KING C	16 - ULUNDI TO OKHUKHO (LOCAL) LAZA TAXI RANK TURN RIGHT TO JOIN P ETSHWAYOP700 PASS MGABABA RESEI DI PLAZA TAXI RANK USING THE SAME RO	RINCESS MAGOGO STREET, AND TURN LEFT TO AVE LOADING AND OFF LOADING ALONG THE R DUTE.	O JOIN KING DINIZULU HIGHWAY AND TURN OAD PROCEED TO OKHUKHO MINE AND TURN
12.15	FROM ULUNDI P TO DUMANENI F	RESERVE LOADING AND OFF LOADING AL	RINCESS MAGOGO STREET AND TURN LEFT TO ONG THE ROAD PASS TSHENILOLWAZI SCHOO DOL AND TURN BACK TO ULUNDI-PLAZA TAXI R/	L PROCEED TO DUMANENI AND PASS
12.16	FROM ULUNDI-F KING CETSHWA	YO AND TURN LEFT WITH D1700 PROCEE	ESS MAGOGO STREET AND TURN LEFT TO KING D TO HLOPHEKHULU TURN RIGHT TO D1715 PA X TO ULUNDI-PLAZA TAXI RANK USING THE SA	ASS KWAGIJIMA STORE AND TURN BACK AND
12.17	FROM ULUNDI P HIGHWAY PROC LOADING AND C P52/R66 AND TU TO EZIMFABENI ROAD, PROCEE LOADING ALONG THULASIZWE RE HOSPITAL AND	EED TO JOIN P522, PROCEED TO MADAK IFF LOADING ALONG THE ROAD, PROCEI IRN LEFT WITH P487 TO KWACEZA PRO RESERVE LOADING AND OFF LOADING A D TO DAMBA RESERVE LOADING AND OF 3 THE ROAD, PROCEED TO KWA BRUSH F SERVE LOADING AND OFF LOADING ALC	GHT TO JOIN PRINCESS MAGOGO STREET AND A RESERVE LOADING AND OFF LOADING ALONG D TO MAME RESERVE, LOADING AND OFF LOA CEED TO PHANGODE RESERVE LOADING AND LONG THE ROAD, PROCEED TO DLABANE RESE F LOADING ALONG THE ROAD, PROCEED TO N RESERVE LOADING AND OFF LOADING ALONG T NG THE ROAD, PROCEED TO KWADUVELA RES RED TO MPHONGOZINI SCHOOL LOADING AND OF	G THE ROAD, PROCEED TO NDINDE RESERVE DING ALONG THE ROAD PROCEED WITH OFF LOADIND ALONG THE ROAD, PROCEED ERVE LOADING AND OFF LOADING ALONG THE HLONGA RESERVE LOADING AND OFF ITHE ROAD, TURN WITH D1722 TO SERVE, AND TURN LEFT TO THULASIZWE
12.18	FROM ULUNDI-T LEFT TO JOIN P KWAMAHLEZA F TO JOIN P704,P OGODWENI RES TURN BACK WIT	244 AND PROCEED PASS NKONJENI ARE RESERVE AND TURN RIGHT TO JOIN 2292 ROCEED AND PASS IDLEBE STORE AND SERVE PROCEED TO D1718 AND TURN F	NCESS MAGOGO STREET AND TURN RIGHT TO A, AND PROCEED TO MHLAHLANE RESERVE AN	ND TURN RIGHT TO JOIN P704 PROCEED TO (WANGENETSHENI RESERVE AND TURN BACK AND TURN RIGHT WITH 2293 PROCEED TO HOOL PROCEED TO MLOVU RESERVE AND
12.19	FROM ULUNDI P TO P522 PASS N ROAD PROCEE LOADING AND C	IDINDE RESERVE PROCEED PASS KWAM D PASS SONKESHANA PRIMARY SCHOOI IFF LOADING ALONG THE ROAD PROCEE	RINCESS MAGOGO STREET AND TURN RIGHT T AME TURN LEFT WITH D1820 TO OSUTU RESE LOADING AND OFF LOADING ALONG THE ROA D AND PASS QUEEN KAMSWELI SCHOOL LOAD F LOADING ALONG THE ROAD AND TURN BACK	RVE LOADING AND OFF LOADING ALONG THE D ,PROCEED AND PASS OSUTHU SCHOOL ING AND OFF LOADING ALONG THE ROAD
12.20	FROM ULUNDI P TURN RIGHT TO LANDULWAZI PF	JOIN R34 LOADING AND OFF LOADING A RIMARY SCHOOL AND PROCEED TO ESIG RIMARY SCHOOL LOADING AND OFF LOA	DIN PRINCESS MAGOGO STREET AND TURN LEI LONG THE ROAD PROCEED AND PASS MAKHO ODIPHOLA RESERVE LOADING AND OFF LOADI DING ALONG THE ROAD AND TURN BACK TO UL	SINI RESERVE AND TURN RIGHT TO ING ALONG THE ROAD, PROCEED AND PASS
12.21	FROM ULUNDI P PROCEED TO UI PROCEED AND STORE LOADING LOADING ALONG PENTECOSTAL	LUNDI 19 WITH P52 AND TURN RIGHT TO CROSS MAPHOMA BRIDGE PASS MPOFA & AND OFF LOADING ALONG THE ROAD F & THE ROAD AND TURN LEFT PASS MPUI CHURCH LOADING AND OFF LOADING AL	DIN PRINCESS MAGOGO STREET AND TURN LEI JOIN R34, PROCEED TO EMAKHOSINI RESERVE ZANA CRÈCHE PROCEED TO P47 AND TURN RIG ROCEED AND TURN RIGHT WITH PASS BUHLEE IGAMHLOPHE POLICE STATION LOADING AND (ONG THE ROAD PROCEED WITH D 3142 LOADIN IVE AND TURN BACK TO ULUNDI-PLAZA TAXI R/	E LOADING AND OFF LOADING ALONG THE GHT TO DENNY DALTON PASS MDUMEZWENI BELANGA SCHOOL LOADING AND OFF OFF LOADING ALONG THE ROAD PASS NG AND OFF LOADING ALONG THE ROAD AND
12.22	FROM ULUNDI – PROCEED TO UI OFF LOADING A PROCEED TO P2	LUNDI 19 WITH R 66 TO JOIN R34 PASS E LONG THE ROAD PROCEED WITH P432 T 250,LOADING AND OFF LOADING ALONG	TANCE) JOIN PRINCESS MAGOGO STREET AND TURN L MAKHOSINI RESERVE AND TURN LEFT TO BABA D BABANAGO PASS KONINGSDAL FARM PROC THE ROAD TURN RIGHT TO JOIN P48 PROCEED D TO BABANANGO TAXI RANK AND TURN BACK	ANANGO RESERVE WITH P432 LOADING AND EED AND CROSS MPEMBENI BRIDGE TO BABANANGO LOADING AND OFF LOADING
12.23	FROM ULUNDI-F TO JOIN P522,Pf LOADING ALONG LEFT TO KWA-C LOADING AND C DAMBA RESERV PROCEED TO K' LOADING ALONG	ROCEED TO MADAKA RESERVE LOADING 3 THE ROAD, PROCEED TO MAME RESEF EZA PROCEED TO PHANGODE RESERVE VET LOADING ALONG THE ROAD, PROCEI (E LOADING AND OFF LOADING ALONG T WA-BRUSH RESERVE LOADING AND OFF	RINCESS MAGOGO STREET AND TURN RIGHT T AND OFF LOADING ALONG THE ROAD, PROCEI IVE, LOADING AND OFF LOADING ALONG THE R LOADING AND OFF LOADING ALONG THE ROAD ED TO DLABANE RESERVE LOADING AND OFF L HE ROAD, PROCEED TO NHLONGA RESERVE LO LOADING ALONG THE ROAD, TURN WITH D172 RESERVE PROCEED TO P487 TURN RIGHT TO	ED TO NDINDE RESERVE LOADING AND OFF (OAD PROCEED WITH P522) R66 AND TURN 0, PROCEED TO EZIMFABENI RESERVE, OADING ALONG THE ROAD, PROCEED TO DADING AND OFF LOADING ALONG THE ROAD, TO THULASIZWE RESERVE LOADING AND OFF
12.24	FROM ULUNDI P		NINCESS MAGOGO STREET AND TURN LEFT TO DCEED TO DUMANENI RESERVE LOADING AND	

		transport Department: Transport Province of KwaZulu-Nat	al GAZETTE LGKZNG38-2022-DEC REGION: ALL
12.25	2.25 KZPRERC2798304 - ULUNDI TO DUNDEE (LONG DISTANCE) FROM ULUNDI TAXI RANK TURN RIGHT TO JOIN PRINCESS MAGOGO AND TURN LEFT TO JOIN KING DINIZULU HIGHWAY JOIN R66, PROCEED TO ULUNDI19 AND TURN RIGHT TO JOIN R34 PROCEED AND TURN LEFT TO JOIN R33, TURN LEFT AND PROCEED WITH R33 TO DUNDEE AND TURN RIGH TAXI RANK, OFFLOAD AND LOAD PASSENGERS BACK TO ULUNDI USING THE SAME ROUTE.		
12.26	FROM ULUNDI T 19 TURN RIGHT	TO JOIN R34, PROCEED TO R33, PR	IISTANCE) INCESS MAGOGO STREET, TURN LEFT TO JOIN KING DINUZULU HIGHWAY, PROCEED TO ULUNDI OCEED TO DUNDEE PROCEED TO R602, PROCEED TO N11 BECOMING NEWCASTLE ROAD, REET OFF LOADING AND LOADING AND BACK TO ULUNDI USING THE SAME ROUTE.
12.27	FROM ULUNDI P		DIN PRINCESS MAGOGO AND TURN LEFT TO JOIN KING DINIZULU STREET, TURN LEFT TO JOIN REET AND TURN BACK TO ULUNDI PLAZA TAXI RANK USING THE SAME ROUTE.
12.28	FROM ULUNDI T JOIN P522 PROC PROCEED TO P PROCEED TO N PROCEED TO TH RIGHT TO JOIN VOLKRUST PRO	EED TO MADAKA RESERVE, PROCE HANGODE RESERVE, PROCEED TO LONGA RESERVE, PROCEED TO K IULASIZWECEZA HOSPITAL, PROC R34, AND TURN RIGHT TOWARDS VF CEED TO R23, PROCEED TO N3, PR	HANNESBURG (LONG DISTANCE) NCESS MAGOGO STREET AND TURN RIGHT TO JOIN KING DINIZULU HIGHWAY AND TURN LEFT TO ED TO MAME RESERVE, PROCEED WITH P522/R66 AND TURN LEFT TO P487 TO KWACEZA EZIMFABENI RESERVE, PROCEED TO DLABANE RESERVE PROCEED, TO DAMBA RESERVE WABRUSH RESERVE, UNN WITH D1722 TO RESERVE, PROCEED TO MAMDUVELA RESERVE ED TO MHONGOZINI SCHOOL PROCEED TO KWADUVELA LOADING PROCEED TO P487, TURN 3YHEID, AND TURN LEFT TO JOIN R33 TURN RIGHT PROCEED TO JOIN N11 PROCEED TO DOCEED TO M2 PROCEED TO JOIN RISSIK STREET PROCEED TO PARK CITY RANK, LOADING AND TO ULUNDI USING THE SAME ROUTE.
12.29	FROM ULUNDI P JOIN R34 PROCI LEFT TO JOIN P	EED AND TURN LEFT TO JOIN R 33 A 483 TURN LEFT TO JOIN N11 TURN F	DISTANCE) DIN PRINCESS MAGOGO TURN LEFT TO JOIN KING DINUZULU HIGHWAY JOIN R66 TURN RIGHT TO ND TURN LEFT PROCEED AND TURN RIGHT AT BLOOD RIVER INTERSECTION, PROCEED TURN IGHT TO JOIN ALLEN STREET JOIN MURCHISON STREET AND TURN TO NEWCASTLE TAXI RANK S, PICK UP PASSENGERS AND RETURN TO ULUNDI USING THE SAME ROUTE.

		transport Department: Transport Province of KwaZulu-Natal		GAZETTE LGKZNG38-2022-DEC REGION: ALL
1)	Application Nur	nber: APP0046808	2)	Gazette Number: LGKZNG38-2022-DEC
3)	Applicant: MF M ID NO. 61040460 Association: MA		4)	Applicant Address: PO BOX 24 MAHLABATHINI
5)	Existing Licence ID NO. NOT APP	e Holder: NOT APPLICABLE PLICABLE	6)	3865 Existing Licence Holder Address: NOT APPLICABLE
7)	Type of applicat	tion: ADD AUTHORISATIONS/ROUTES	0)	Operating Licence Number: LGKZN0803000066
7)			8)	
9)	Vehicle Type: M		10)	1 X 15 (SEATED) + 0 (STANDING)
11)	Region: ZULUL/			
12.1	FROM ULUNDI F GUMEDE STREE LOADING AND C		TO JOIN	
12.2	.2 KZPRERC2797079 - ULUNDI TO MKHAZANA (LOCAL) FROM ULUNDI PLAZA TAXI RANK TURN RIGHT TO JOIN PRINCESS MAGOGO CROSS KING DINIZULU STRAIGHT TO MKHAZANE LOADING AND OFF- LOADING ALONG THE ROAD STRAIGHT AND PASS MAQHINGA HIGH SCHOOL TURN RIGHT TOWARDS GODLUMKHONTO PRIMARY SCHOOL AND TURN BACK TOWARDS WHITE UMFOLOZI BRIDGE TOWARDS KWAMJIBHA RESERVE AND TURN BACK TO ULUNDI PLAZA TAXI RANK USING THE SAME ROUTE.			
12.3	KZPRERC2797177 - ULUNDI TO UNIT C & D (LOCAL) FROM ULUNDI PLAZA TAXI RANK TURN RIGHT TO JOIN PRINCESS MAGOGO STREET AND TURN LEFT JOIN KING ZWELITHINI STREET PROCEED AND PASS UNIT C LOADING AND OFF LOADING ALONG THE ROAD PASS, PRINCE DABULAMANZI SCHOOL TURN RIGHT TO JOIN KING SHAKA STREET TO SECTION D AND TURN LEFT TO JOIN DR. DENNIS MADIDE STREET PROCEEDING TO EMTHONJANENI STREET LOADING AND OFF LOADING ALONG THE ROAD TURN RIGHT TO JON F.T MDLALOSE STREET LOADING AND OFF LOADING ALONG THE ROAD. TURN BACK TO ULUNDI PLAZA TAXI RANK USING THE SAME ROUTE.			
12.4	FROM ULUNDI F		N RIGHT	URN RIGHT TO JOIN KING DINIZULU ROAD LOADING AND OFF TO JOIN P702 LOADING AND OFF LOADING ALONG THE ROAD IK USING THE SAME ROUTE.
12.5	FROM ULUNDI F JOIN P244\MAYI PROCEED TO K LOADING ALON	WANE-MASHONA JUNCTION TURN RIGHT WITH D1721 TO N WAPHINDANGENE RESERVE LOADING AND OFF LOADING A	KONJEN	ET AND TURN RIGHT TO JOIN KING DINIZULU AND TURN LEFT TO II HOSPITAL LOADING AND OFF LOADING ALONG THE ROAD HE ROAD, PROCEED TO KWANGILAZI STORE LOADING AND OFF YA AND TURN RIGHT WITH P244 BACK TO ULUNDI PLAZA TAXI
12.6	FROM ULUNDI F	PROCEED TO MHLAHLANE RESERVE LOADING AND OFF L	OADING	T AND TURN RIGHT TO JOIN KING DINIZULU STREET AND TURN ALONG THE ROAD, PASS THWASANE HIGH SCHOOL PROCEED TO I BACK TO ULUNDI PLAZA TAXI RANK USING THE SAME ROUTES.
12.7	FROM ULUNDI F RIGHT TO JOIN ROAD AND PRO ALONG THE RO LOMO RESERVE PROCEED WITH	P702 PROCEED AND PASS MASHONA, PASS ST FRANSIS, PA CEED TO XOLO LOADING AND OFF LOADING ALONG THE F AD AND TURN LEFT TO XASANA RESERVE LOADING AND OI E LOADING AND OFF LOADING ALONG THE ROAD ,PROCEEL	ASS KW Road Pi FF Load D To Isif Along	ET AND TURN RIGHT TO JOIN KING DINIZULU HIGHWAY AND TURN AVUTHELA RESERVE, LOADING AND OFF LOADING ALONG THE ROCEED TO ISPHIVA RESERVELOMO LOADING AND OFF LOADING DING ALONG THE ROAD.AND TURN BACK TO P702 PROCEED TO PHIVA RESERVE LOADING AND OFF LOADING ALONG THE ROAD I THE ROAD AND PASS MTHUNZIWOXOLO SCHOOL PROCEED UNDI PLAZA TAXI RANK USING THE SAME ROUTE.
12.8	FROM ULUNDI F RIGHT TO JOIN RESERVE LOAD	P702 AND PROCEED TO NTANDAKUWELA RESERVE LOADIN	NG AND ANGOYA	T AND TURN RIGHT TO JOIN KING DINIZULU HIGHWAY, TURN OFF LOADING ALONG THE ROAD, PROCEED TO MANEKWANE NE RESERVE LOADING AND OFF LOADING AND OFF LOADING ME ROUTE.
12.9	FROM ULUNDI-F WITH P702 AND			EET AND TURN RIGHT TO JOIN KING DINIZULU AND TURN RIGHT NG THE ROAD, PASS WELA PRIMARY SCHOOL AND TURN BACK
12.10	FROM ULUNDI – JOIN KING MPAI	NDE STREET, PASS KING MAGEBA PUBLIC SCHOOL AND BA		URN LEFT TO JOIN KING ZWELITHINI ROAD, AND TURN RIGHT TO JLUNDI –PLAZA TAXI RANK WITH SAME ROUTE.
12.11	FROM ULUNDI – KING CETSHWA LOADING ALON	YO HIGHWAYYP700 TURN RIGHT TOWARDS THENGISANGAY G THE ROAD PROCEED TO THOKOZA RESERVE AND RETUR	/E PRIM	EET, AND TURN LEFT TO JOIN KING DINIZULU, TURN LEFT TO JOIN ARY SCHOOL AND PASS THOKOZA STORE LOADING AND OFF (WITH SAME ROUTE TO ULUNDI-PLAZA TAXI RANK.
12.12	FROM ULUNDI-F			ET AND TURN LEFT TO JOIN KING DINIZULU AND TURN LEFT TO BACK TO JOIN P700 TOWARDS EZIHLABENI RESERVE AND BACK TO

		transport	GAZETTE
22		Department:	LGKZNG38-2022-DEC
		Transport	REGION: ALL
	SALIKANG SALIK	Province of KwaZulu-Natal	REGION: ALL
12.13	FROM ULUNDI - NQUNQE PRIMA THE ROAD AND TURN BACK TO DINDI RESERVE LOADING ALONG LOADING ALONG	NRY SCHOOL, PASS MLABA TRIBAL AUTH TURN BACK TO P700 TURN LEFT TO KW P700, TURN LEFT TO NTABANKULU RESS : WITH P700 LOADING AND OFF LOADING G THE ROAD AND TURN BACK TO P700 P JFF LOADING ALONG THE ROAD AND TU	PRINCESS MAGOGO AND TURN LEFT TO JOIN KING CETSHWAYO HIGHWAY VP700 PASS ORITY SCHOOL, TURN LEFT TO NTILINGWE RESERVE LOADING AND OFF LOADING ALONG ATHUTHU, PROCEED TO NKONJANE LOADING AND OFF LOADING ALONG THE ROAD ,AND RVE LOADING AND OFF LOADING ALONG THE ROAD. TURN BACK TO P700 PROCEED TO ALONG THE ROAD ,TURN RIGHT WITH D1702 TO NJOMELWANE RESERVE LOADING AND OFF ROCEED AND PASS NHLUNGWANE HIGH SCHOOL TURN LEFT TO ZILULWANE RESERVE RN BACK TO P700 TURN RIGHT WITH D1733 TO NQULWANE RESERVE LOADING AND OFF ED AND TURN LEFT WITH HLUSHWANA PRIMARY SCHOOL TO BHEKIMBAZO RESERVE AND OUTE.
12.14	FROM ULUNDI F LEFT TO KING C		PRINCESS MAGOGO STREET, AND TURN LEFT TO JOIN KING DINIZULU HIGHWAY AND TURN RVE LOADING AND OFF LOADING ALONG THE ROAD PROCEED TO OKHUKHO MINE AND TURN OUTE.
12.15	FROM ULUNDI F TO DUMANENI F	RESERVE LOADING AND OFF LOADING A	PRINCESS MAGOGO STREET AND TURN LEFT TO KING CETSHWAYO\P700 AND TURN RIGHT LONG THE ROAD PASS TSHENILOLWAZI SCHOOL PROCEED TO DUMANENI AND PASS OOL AND TURN BACK TO ULUNDI-PLAZA TAXI RANK USING THE SAME ROUTE.
12.16	FROM ULUNDI-F KING CETSHWA	YO AND TURN LEFT WITH D1700 PROCE	EESS MAGOGO STREET AND TURN LEFT TO KING DINIZULU HIGHWAY AND TURN LEFT TO ED TO HLOPHEKHULU TURN RIGHT TO D1715 PASS KWAGIJIMA STORE AND TURN BACK AND CK TO ULUNDI-PLAZA TAXI RANK USING THE SAME ROUTE.
12.17	FROM ULUNDI F HIGHWAY PROC LOADING AND C P52/R66 AND TU TO EZIMFABENI ROAD, PROCEE LOADING ALON THULASIZWE RE HOSPITAL AND	CEED TO JOIN P522, PROCEED TO MADA OFF LOADING ALONG THE ROAD, PROCE INN LEFT WITH P487 TO KWACEZA PR RESERVE LOADING AND OFF LOADING D TO DAMBA RESERVE LOADING AND O G THE ROAD, PROCEED TO KWA BRUSH ESERVE LOADING AND OFF LOADING AL	IGHT TO JOIN PRINCESS MAGOGO STREET AND TURN RIGHT TO JOIN KING DINUZULU (A RESERVE LOADING AND OFF LOADING ALONG THE ROAD, PROCEED TO NDINDE RESERVE ED TO MAME RESERVE, LOADING AND OFF LOADING ALONG THE ROAD PROCEED WITH DCEED TO PHANGODE RESERVE LOADING AND OFF LOADIND ALONG THE ROAD, PROCEED ALONG THE ROAD, PROCEED TO DLABANE RESERVE LOADING AND OFF LOADING ALONG THE FLOADING ALONG THE ROAD, PROCEED TO NHLONGA RESERVE LOADING AND OFF RESERVE LOADING AND OFF LOADING ALONG THE ROAD, TURN WITH D1722 TO ONG THE ROAD, PROCEED TO KWADUVELA RESERVE, AND TURN LEFT TO THULASIZWE EED TO MPHONGOZINI SCHOOL LOADING AND OFF LOADING ALONG THE ROAD AND BACK TO
12.18	FROM ULUNDI-T LEFT TO JOIN P KWAMAHLEZA F TO JOIN P704,P OGODWENI RES TURN BACK WIT	244 AND PROCEED PASS NKONJENI AR RESERVE AND TURN RIGHT TO JOIN 2293 ROCEED AND PASS IDLEBE STORE AND SERVE PROCEED TO D1718 AND TURN	AL) INNERSS MAGOGO STREET AND TURN RIGHT TO JOIN KING DINIZULU HIGHWAY AND TURN EA, AND PROCEED TO MHLAHLANE RESERVE AND TURN RIGHT TO JOIN P704 PROCEED TO 2,PROCEED TO GOQO RESERVE, PROCEED TO KWANGENETSHENI RESERVE AND TURN BACK TURN RIGHT TO D1718, PASS IDLEBE SCHOOL AND TURN RIGHT WITH 2293 PROCEED TO RIGHT WITH P704 PASS MWELASE PRIMARY SCHOOL PROCEED TO MLOVU RESERVE AND D SITETEMU RESERVE LOADING AND OFF LOADING ALONG THE ROAD AND TURN BACK TO
12.19	FROM ULUNDI F TO P522 PASS N ROAD PROCEE LOADING AND C	NDINDE RESERVE PROCEED PASS KWAN D PASS SONKESHANA PRIMARY SCHOO DFF LOADING ALONG THE ROAD PROCE!	PRINCESS MAGOGO STREET AND TURN RIGHT TO JOIN KING DINIZULU HIGHWAY PROCEED MAME TURN LEFT WITH D1820 TO OSUTU RESERVE LOADING AND OFF LOADING ALONG THE L LOADING AND OFF LOADING ALONG THE ROAD ,PROCEED AND PASS OSUTHU SCHOOL ED AND PASS QUEEN KAMSWELI SCHOOL LOADING AND OFF LOADING ALONG THE ROAD FF LOADING ALONG THE ROAD AND TURN BACK TO ULUNDI PLAZA TAXI RANK USING THE
12.20	FROM ULUNDI F TURN RIGHT TO LANDULWAZI PF) JOIN R34 LOADING AND OFF LOADING / RIMARY SCHOOL AND PROCEED TO ESIO RIMARY SCHOOL LOADING AND OFF LOA	OIN PRINCESS MAGOGO STREET AND TURN LEFT TO JOIN KING DINIZULU HIGHWAY AND ALONG THE ROAD PROCEED AND PASS MAKHOSINI RESERVE AND TURN RIGHT TO GODIPHOLA RESERVE LOADING AND OFF LOADING ALONG THE ROAD, PROCEED AND PASS JDING ALONG THE ROAD AND TURN BACK TO ULUNDI PLAZA TAXI RANK USING THE SAME
12.21	FROM ULUNDI F PROCEED TO U PROCEED AND STORE LOADING LOADING ALONG PENTECOSTAL	LUNDI 19 WITH P52 AND TURN RIGHT TC CROSS MAPHOMA BRIDGE PASS MPOFA G AND OFF LOADING ALONG THE ROAD G THE ROAD AND TURN LEFT PASS MPU CHURCH LOADING AND OFF LOADING AI	OIN PRINCESS MAGOGO STREET AND TURN LEFT TO JOIN KING DINIZULU HIGHWAY JOIN R34, PROCEED TO EMAKHOSINI RESERVE LOADING AND OFF LOADING ALONG THE ZANA CRÈCHE PROCEED TO P47 AND TURN RIGHT TO DENNY DALTON PASS MDUMEZWENI PROCEED AND TURN RIGHT WITH PASS BUHLEBELANGA SCHOOL LOADING AND OFF NGAMHLOPHE POLICE STATION LOADING AND OFF LOADING ALONG THE ROAD PASS ONG THE ROAD PROCEED WITH D 3142 LOADING AND OFF LOADING ALONG THE ROAD AND RVE AND TURN BACK TO ULUNDI-PLAZA TAXI RANK USING THE SAME ROUTE.
12.22	FROM ULUNDI – PROCEED TO U OFF LOADING A PROCEED TO P	LUNDI 19 WITH R 66 TO JOIN R34 PASS E LONG THE ROAD PROCEED WITH P432 1 250,LOADING AND OFF LOADING ALONG	TANCE) JOIN PRINCESS MAGOGO STREET AND TURN LEFT TO JOIN KING DINIZULU HIGHWAY, AND MAKHOSINI RESERVE AND TURN LEFT TO BABANANGO RESERVE WITH P432 LOADING AND O BABANAGO PASS KONINGSDAL FARM PROCEED AND CROSS MPEMBENI BRIDGE THE ROAD TURN RIGHT TO JOIN P48 PROCEED TO BABANANGO LOADING AND OFF LOADING ID TO BABANANGO TAXI RANK AND TURN BACK TO ULUNDI –PLAZA TAXI RANK USING THE
12.23	FROM ULUNDI-F TO JOIN P522,PI LOADING ALONG LEFT TO KWA-C LOADING AND C DAMBA RESERV PROCEED TO K' LOADING ALONG	ROCEED TO MADAKA RESERVE LOADIN G THE ROAD, PROCEED TO MAME RESE IEZA PROCEED TO PHANGODE RESERVE DFF LOADING ALONG THE ROAD, PROCE /E LOADING AND OFF LOADING ALONG T WA-BRUSH RESERVE LOADING AND OFF	PRINCESS MAGOGO STREET AND TURN RIGHT TO JOIN KING DINIZULU HIGHWAY PROCEED 3 AND OFF LOADING ALONG THE ROAD, PROCEED TO NDINDE RESERVE LOADING AND OFF RVE, LOADING AND OFF LOADING ALONG THE ROAD, PROCEED WITH P522 R66 AND TURN 1 LOADING AND OFF LOADING ALONG THE ROAD, PROCEED TO EZIMFABENI RESERVE, ED TO DLABANE RESERVE LOADING AND OFF LOADING ALONG THE ROAD, PROCEED TO THE ROAD, PROCEED TO NHLONGA RESERVE LOADING AND OFF LOADING ALONG THE ROAD, 1 LOADING ALONG THE ROAD, TURN WITH D172 TO THULASIZWE RESERVE LOADING AND OFF 1 LOADING ALONG THE ROAD, TURN WITH D172 TO THULASIZWE RESERVE LOADING AND OFF 1 RESERVE PROCEED TO P487 TURN RIGHT TO JOIN R34, TURN RIGHT AND PROCEED TO
12.24	FROM ULUNDI F		RINCESS MAGOGO STREET AND TURN LEFT TO JOIN KING DINUZULU AND TURN LEFT TO OCEED TO DUMANENI RESERVE LOADING AND OFFLOADING AND BACK THROUGH THE SAME



		Transport Department: Transport Province of KwaZulu-Natal		GAZETTE LGKZNG38-2022-DEC REGION: ALL
1)	Application Numb	er: APP0130356	2)	Gazette Number: LGKZNG38-2022-DEC
3)	Applicant: VN GUN ID NO. 5902180733 Association: HLUH		4)	Applicant Address: PO BOX 1519 MTUBATUBA 3935
5)	Existing Licence F ID NO. 5709035711	lolder: GS GUMEDE 1085	6)	Existing Licence Holder Address: 289 PHASE 2 ALEXANDRA JHB GAUTENG 2090
7)	Type of application LICENCE	n: DECEASED TRANSFER AND NEW OPERATING	8)	Operating Licence Number: LKNKZN0110356
9)	Vehicle Type: MIN	IBUS	10)	1 X 14 (SEATED) + 0 (STANDING)
11)	Region: UMKHAN	YAKUDE		
12.1	FROM HLUHLUWE			N LEFT ONTO N2 ROAD, PASS BUSHLANDS AREA, MFEKAYI, BA TOWN TAXI RANK AND RETURN USING THE SAME ROUTE.
12.2	2207TM2207XJ1005 FROM HLUHLUWE MBONAMBI AREA,	51955 - HLUHLUWE TO EMPANGENI TURN RIGHT ONTO R22 ROAD PASS MKONGE FARM, TUR	RN LEFT	ONTO N2 ROAD PROCEED TO MTUBA, KWAMSANE, MFOLOZI, ROAD, RICHARDSBAY, TURN RIGHT ONTO N2 ROAD, PASS NSEZI
12.3	2207TM2206LS1005 FROM HLUHLUWE TURN LEFT ONTO ONTO 258 ROAD M	51956 - HLUHLUWE TO DURBAN TOWN, USING THE SAME ROUTE AS ABOVE ON N2 ROAE R66 ROAD, GINGINDLOVU PROCEED TO DOKODWENI, TU	ÍRN RIGI 74 ROAD	EMPANGENI RAIL, DLANGEZWA, ON R102 ROAD PASS MTHUNZINI HT ONTO N2 ROAD, TURN LEFT TO TUGELA PLAZA AND RIGHT , TURN RIGHT ONTO D233 ROAD, PROCEED ONTO R102 ROAD, OAD, PASS M43 ROAD TONGAAT.
12.4			AD, PAS	S NGWENI, MHLOSINGA, BAYALA, TURN RIGHT ONTO TO MKHUZE
12.5	FROM HLUHLUWE ROAD, PASS EMEL PLAZA, PROCEED	O, BETHAL, KINROSS, LEANDRA, TURN LEFT ONTO R29 F	ROAD, T	AD, PASS MKUZE, PONGOLA, PIET RETIEF, PROCEED ONTO R29 JRN RIGHT ONTO N17 ROAD, PASS SPRINGS, BRAKPAN TOLL ONTO N17 ROAD PASS CLEVELAND, TURN LEFT ONTO RISSIK T, ENTERING PARK CITY RANK AND RETURN.

and the second		transport Department: Transport Province of KwaZulu-Natal		GAZETTE LGKZNG38-2022-DEC REGION: ALL
,	Application Num	ber: APP0141820	2)	Gazette Number: LGKZNG38-2022-DEC
	Applicant: AMEE ID NO. 1988/0093 Association: NC		IS 4)	Applicant Address: P.O. BOX 19 VERULAM 4340
	Existing Licence ID NO. NOT APP	Holder: NOT APPLICABLE	6)	Existing Licence Holder Address: NOT APPLICABLE
	Type of applicat	ion: NEW OPERATING LICENCE	8)	Operating Licence Number: 1291098
,	Vehicle Type: Bl	S	10)	1 X 60 (SEATED) + 28 (STANDING)
	Region: ETHEK\	VENI AND ILEMBE		
	ALONG ROAD 2. LEO BOYD HIGH STREET, CONTII WAYINTO SOLDI ALBERT STREET NORTHERN FRE TOTAL DISTANC FORWARD JOUF FROM VERULAW ROAD, TANAGAF HIGHWAY (N2) IN DRIVE TURN LEF RETURN JOURN FROM LA LUCIA ACROSS NATION (R627) AND PRO IRELAND STREE SUBJECT TO TH VERULAM NO PA' PASSENGERS A ROUTE DESCRIF FROM EXUPHAK PASSING INAND TURN INTO IREL RANK AND RETL SUBJECT TO TH STATION AND O PERSONS WHO FROM VERULAW AND RETURN. SUBJECT TO TH GROUPOF PERS OR MORE OF TH (II) A RELIGIOUS (IV) A SPORTS M (V) A PICNIC OR	AND PROCEED INTO AND ALONG ROAD 94 TO JUNCT WAY, CONTINUE ALONG LEO BOYD HIGHWAY INTO A VUE ALONG STANGER STREET INTO ALONG PRINCE. ERS WAY BUS RANK AND RETURN FROM BUS RANK 'INTO AND ALONG OLD FORT ROAD, CONTINUE ALOI E WAY INTO AND ALONG LEO BOYD HIGHWAY AND C E: 37 KILOMETERS. 'INEY: IBUS RANK PROCEED VIA IRELAND STREET, ROAD 7 RWAY (UMHLANGA ROCKS TERMINUS) LAGOON DRI TO UMHLANGA ROCKS DRIVE (ROAD 92) PROCEED ALC EY: MALL TERMINUS TO VERULAM BUS RANK VIA WILLIA VAL HIGHWAY (N2) SPUR INTO UMHLANGA ROCKS VI, CEED ALONG MAIN ROAD 398 (R627), NATIONAL HIGH T. E CONDITIONS THAT ON THE FORWARD TRIPS BETW 'HE INTERSECTION OF THE NATIONAL HIGHWAY N2 A SSENGERS SHALL BE PICKED UP BETWEEN THE SA ND THEIR PERSONAL EFFECTS: FROM EKUPHAKAME PTION: 'AMENI STORE SITUATED ON ROAD 93, 3.5KILOMETEI A POLICE STATION, TAFULENI, WYLD MEMORIAL SCY- INTO STREE ALONG IRELAND STREET ROSS OVER INTO STREE SITUATED ON ROAD 93, 3.5KILOMETEI A POLICE STATION, TAFULENI, WYLD MEMORIAL SCY- INTO STREE ALONG IRELAND STREET CROSS OVER INTO STREE ALONG IRELAND STREET CROSS OVER INTO STREET ALONG INCLEND AND THE SA OVER INTO STREET ALONG INCLEND A GROUP AND I BUS RANK TO POINTS WITHIN AN AREA WITH A RAD E CONDITION THAT ON FORWARD TRIPS TO VERULA NO THE RETURN TRIP TO EKUPHAKAMENI STORE SO VER IS TO SUNDERTAKE THE FORWARD AND THE RETURN CONDITION THAT ON FORWARD TRIPS TO VERULA NO THE RETURN TRIP TO EXUPHAKAMENI STORE OF SO IS OND SUNDERTAKE THE FORWARD AND THE RETURN IS UNDERTAKE THE FORWARD AND THE RETURN IE FOLLOWING OCCASIONS: GATHERING IEETING, EITHER AS COMPETITORS OR AS SPECTATI ANY OTHER SIMILAR FORM OF ORGANISED AMUSEN	ION WITH ROA ND ALONG NOT ALFRED STRE ALONG SOLDII CONTINUE AS F CONTINUE AS F CONTINUE AS F COCEAN WA ACROSS ROAL DNG THIS ROA M CAMBELL DI A ROUTE MENT WAY (N2) ROA FEEN VERULAN ND ROAD RE2 DI COMPASSEN CON STREE D JOUR STRE	, NATIONAL HIGHWAY (N2), MAIN ROAD 398 (R627), LIGHTHOUSE Y, RIDGE ROAD, LIGHTHOUSE ROAD, ACROSS NATIONAL 94 AND TURN LEFT INTO ADDISON DRIVE, ALONG ADDISON D TO THE TERMINUS AT LA LUCIA MALL. RIVE, ADDISON DRIVE, UMHLANGA ROCKS DRIVE 9ROAD 92) TIONED IN FORWARD JOURNEY, RETURN TO MAIN ROAD 398 AD MR96, ROAD 79 AND IRELAND STREET TO TERMINUS IN M AND LA LUCIA MALL NO PASSENGERS BE SET DOWN BETWEEN 77 AND ON THE RETURN TRIPS BETWEEN LA LUCIA MALL AND DN POINT AND VERULAM. VERULAM BUS RANK AND RETURN. IDA POLICE STATION PROCEED NORTH EAST ALONG R93, STORE, CHUBBY'S GARAGE, CROSS OVER R102 (ROAD 2/1) THEN T AND CONTINUE ALONG IRELAND STREET INTO VERULAM BUS GERS BE SET DOWN AT OR BEFORE REACHING INANDA POLICE BE PICKED UP AT OR AFTER PASSING INANDA POLICE STATION. NAL EFFECTS: NE HUNDRED AND SIXTY) KILOMETERS FROM VERULAM BUS RAME A PARTY FOR THE EXCLUSIVE MUTUAL PURPOSE TO ATTEND ON
	CHUBBY'S GARA ROUTE SCHEDU PASSENGERS A FROM VERULAM	ND THEIR PERSONAL EFFECTS FROM GUMEDE'S ST(GE, BALDEO'S HOUSE, VERULAM. LE: ND THEIR EPRSONAL EFFECTS:		AM BUS RANK VIA PUCKREE'S STORE, K.P NAICKERS STORE, D INANDA ROAD VIA BALDEO'S HOUSE, AMAOUTI BUS STOP AND
	RETURN. ROUTE SCHEDU PASSENGERS A		AND LA LUCIA	VIA UMHLANGA ROCKS ALONG THE FOLLOWING ROUTE:
	ROUTE SCHEDU PASSENGERS A	LE:		EERKALLO'S STORE ALONG NORTH COAST ROAD AND INANDA
	ROUTE SCHEDU PASSENGERS A NAICKERS STOP PROPOSED ADD	ILE: ND THEIR PERSONAL EFFECTS: AMEERKALLO'S STO RE CHUBBY GARAGE, BALDOE'S HOUSE VERULAM ST ITIONAL AUTHORITY		AM BUS RANK, VIA HARIPARSADH'S STORE, PARUK'S STORE, K.P ETURN ALL VIA INANDA ROAD.
	R627, LIGHTHOU PROPOSED ADD	I BUS RANK PROCEED TO UMHLANGA ROCKS TERMII ISE ROAD AND TANAGER WAY TO TERMINUS IN TAN/ ITIONAL AUTHORITY	AGER WAY.	ND STREET, ROAD 79, ROAD MR96, NATIONAL HIGHWAY N2, ROA
	FROM VERULAM (OLD NORTH CO RANK TO ARRIV NORTH TURN LI SET DOWN PASS LEFT INTO SLIPV	AST ROAD) TO ARRIVE AT OTTAWA, PICK UP PASSEN E AT JUNCTION R102, PHOENIX HIGHWAY AND M41, T EFT INTO SLIPWAY TO SIBAYA DRIVE, ALONG SIBAYA SENGERS, TURN AROUND TO ARRIVE AT SIBAYA DRI NAY TO M41, TURN LEFT INTO M41, ALONG M41 TURN	NG IRELAND S NGERS IN OTT URN LEFT INT DRIVE ENTEF VE, ALONG SIE LEFT TO SLIF	, GATEWAY AND RETURN. TREET PROCEED INTO M27, ALONG M27, TURN RIGHT INTO R79 AWA AT BUS STOPS AND CONTINUE ALONG OL NORTH COAST O M41, ALONG M41 TURN LEFT INTO N2 NORTH BOUND, ALONG 1 RIGHT INTO SIBAYA CASINO BUS PARKING AREA, PICK UP AND JAYA DRIVE ARRIVE AT N2 SOUTH BOUND, ALONG N2 SOUTH TUI WAY INTO UMHLANGA ROCKS DRIVE, TURN LEFT INTO WN PASSENGERS AT BUS STOPS AND PROCEED INTO



Department: Transport Province of KwaZulu-Natal

GAZETTE LGKZNG38-2022-DEC

REGION: ALL

LIGHTHOUSE ROAD, ALONG LIGHTHOUSE ROAD TURN LEFT INTO TANAGER WAY, ALONG TANAGER WAY INTO UMHLANGA ROCKS BUS RANK IN TANAGER WAY, RETURN TO VERULAM BUS RANK VIA TANAGER WAY RIGHT INTO LAGOON DRIVE RIGHT INTO LIGHTHOUSE ROAD AND CONTINUE AS PER FORWARD JOURNEY. ROUTE 2

FROM VEBULAM BUS BANK TO UMHLANGA BOCKS VIA M27 M4 SIBAYA GATEWAY AND BETURN

FROM VERULAM BUS HAINK TO UMILLANGA HOCKS VIA M27, M4, SIBAYA, GATEWAY AND HETOHN. FROM VERULAM BUS RANK TURN RIGHT INTO IRELAND STREET, ALONG IRELAND STREET PROCEED INTO M27, ALONG M27 TURN RIGHT INTO M4, ALONG M4 TURN RIGHT INTO SIBAYA DRIVE, ALONG SIBAYA DRIVE TURN LEFT INTO SIBAYA CASINO BUS PARKING AREA. PICK UP AND SET DOWN PASSENGERS, TURN AROUND TO ARRIVE AT SIBAYA DRIVE, TURN LEFT INTO SIBAYA DRIVE TO ARRIVE AT N2 SOUTH BOUND, ALONG N2 SOUTH TURN LEFT INTO SIJPWAY TO M41, TURN LEFT INTO M41, ALONG M41 TURN LEFT INTO SIJPWAY TO UMHLANGA ROCKS DRIVE, ALONG UMHLANGA ROCKS DRIVE AT GATEWAY SET DOWN PASSENGERS AT BUS STOPS AND PROCEED TO LIGHTHOUSE ROAD, ALONG LIGHTHOUSE ROAD TURN LEFT INTO TANAGER WAY, ALONG TANAGER WAY, INTO UMHLANGA ROCKS BUS RANK IN TANAGER WAY RETURN TO VERULAM BUS RANK VIA TANAGER WAY RIGHT INTO LAGOON DRIVE, RIGHTHOUTS LIGHTHOUSE ROAD AND CONTINUE AS PER FORWARD IN URDENEY WAY RIGHT INTO LAGOON DRIVE, RIGHT INTO LIGHTHOUSE ROAD AND CONTINUE AS PER FORWARD JOURNEY CHARTER SERVICE

FROM SUB 116 OF FARM INANDA TO 818 TO A PRE-ARRANGED PICK-UP POINT WITHIN THE METROPOLITAN AREA OF ETHEKWINI AND FROM SUCH POINTS TO POINTS WITHIN THE REPUBLIC OF SOUTH AFRICA AND RETURN PERSONS AND THEIR PERSONAL EFFECTS:

FROM TRENANCE PARK PHASE 3, TRENANCE PARK PHASE 1, MOUNTVIEW TOWNSHIP VERULAM TO SOLDIERS WAY BUS RANK IN DURBAN

FROM TREMANCE PARK PHASE 3, THEMAINCE PARK PHASE 1, MOUNT VIEW TOWISTIFF VENDAMING SOLDIENS WAT DOS TRAINING DOTION. ROUTE DESCRIPTION: FROM BUS STOP OPPOSITE HOUSE NUMBER 13, COTTONWOOD DRIVE, TRENANCE PARK PHASE 3, VERULAM, MAGISTERIAL DISTRICT OF INANDA, PROCEED ALONG COTTONWOOD DRIVE TO JUNCTION WITH MADRONA DRIVE, TURN RIGHT ALONG MADRONA DRIVE TO JUNCTION WITH COTTONWOOD DRIVE, TURN RIGHT INTO COTTONWOOD DRIVE, ALONG COTTONWOOD DRIVE TURN RIGHT INTO LINK ROAD, PROCEED ALONG LINK ROAD INTO TRENANCE DRIVE, TURN RIGHT INTO MARULA CIRCLE, ALONG MARULA CIRCLE PROCEED SOUTH THEN EAST AND THEN NORTH AND WEST TO JUNCTION WITH MADULA CIRCLE THEN TURN RIGHT INTO MARULA CIRCLE ALONG MARULA CIRCLE ALONG BOAD 16, ALONG ROAD INTO TRENANCE DRIVE, DIGNE ALONG CONVECTION RIGHT INTO ROAD 16 ALONG ROAD 16, ALONG ROAD INTO TRENANCE DOING DIGNE ALONG CONVECTION RIGHT INTO ROAD 16, ALONG ROAD 16, LONG ROAD 16, ALONG ROAD 16, TURN INTO MARULA CIRCLE ALONG MARULA CIRCLE ALONG DAD 16, ALONG ROAD 16, ALONG ROAD 16, ALONG DOING DIGNE TURN RIGHT INTO ROAD 16, ALONG ROAD 16, ALONG ROAD 16, ALONG ROAD 16, TURN RIGHT INTO MARULA CIRCLE ALONG DAD 16, ALONG ROAD 16, ALONG ROAD 16, ALONG ROAD 16, ALONG ROAD 16, TURN RIGHT INTO MARULA CIRCLE ALONG MARULA CIRCLE ALONG DAD 16, ALONG ROAD 16, ALONG ROAD 16, ALONG ROAD 16, TURN RIGHT INTO MARULA CIRCLE ALONG MARULA CIRCLE ALONG DAD 16, ALONG ROAD 16, ALONG ROAD 16, ALONG ROAD 16, TURN RIGHT INTO MARULA CIRCLE ALONG DAD 16, ALONG ROAD 1 MAPLE DRIVE TURN LEFT INTO TRENANCE DRIVE, ALONG TRENANCE DRIVE TURN RIGHT INTO ROAD 16 ALONG ROAD 16, ALONG ROAD 16 TURN RIGHT MR 93 ALONG MR93 TURN RIGHT INTO JACARANDA DRIVE (MOUNT VIEW TOWNSHIP), ALONG JACARANDA DRIVE TURN LEFT INTO BRIDGEFORD DRIVE, ALONG BRIDGEFORD DRIVE TURN LEFT INTO KATZKOP DRIVE, ALONG KATZKOP DRIVE TURN LEFT INTO AMORA DRIVE, ALONG INITIALITY ALONG WALTERS TO THE STORM TO SUCATION DATE TO AND A DIVEL WOULD THE TOWN DIVE TO AND ADDIVE TO AND A DRIVE ALONG AMOND DRIVE TURN LEFT INTO AMORA DRIVE ALONG AMONO DRIVE TURN LEFT INTO OLEANDER ROAD TURN RIGHT INTO JACARANDER DRIVE CROSS OVER MR93 INTO ROSEMARY DRIVE (BRINDHAVEN TOWNSHIP) ALONG ROSEMARY DRIVE TURN RIGHT INTO AMORA DRIVE (BRINDHAVEN TOWNSHIP) ALONG ROSEMARY DRIVE TURN RIGHT INTO AMORA DRIVE, ALONG TODD STREET, ALONG TURN RIGHT INTO INTO TODD STREET, ALONG IRELAND STREET PROCEED SOUTH INTO R79 ALONG R79 (OLD NORTH COAST ROAD) TURN RIGHT INTO ADA DALONG NUTTI NTO INTO ROSEMARY DRIVE TURN RIGHT INTO AND ALONG NUTTI NTO AND ALONG NORTHERN FREEWAY THEN LEFT INTO SLIPWAY TO JUNCTION WITH ATHLONE DRIVE, TURN RIGHT INTO AND ALONG AND ALONG ROAD TO JUNCTION WITH R102 WITH R102 OR ROAD 2/1, TURN INTO R102 (2/1) LEFT SAND PROCEED SOUTH ON M4 (398) INTO AND ALONG LOO HIGHWAY INTO AND ALONG NORTHERN FREEWAY THEN LEFT INTO SLIPWAY TO JUNCTION WITH ATHLONE DRIVE, TWO RIGHT INTO WALTER GILBERT ROAD, ALONG MRA AVENUE TURN RIGHT INTO WALTER GILBERT ROAD, ALONG WALTER GILBERT ROAD TURN INTO AND ALONG ATHLONE DRIVE LEFT INTO NMR AVENUE, ALONG NMR AVENUE TURN RIGHT INTO WALTER GILBERT ROAD, ALONG WALTER GILBERT ROAD TURN INTO AND ALONG ATHLONE DRIVE LEFT INTO AND ALONG UNGENI ROAD INTO AND ALONG MRA AVENUE TURN AND ALONG ATHLONE DRIVE ALTOR AND ALONG UNGENI ROAD INTO AND ALONG UNG ANTHERN FREEWAY INTO AND ALONG UNGENI ROAD THEN INTO SOLDIERS WAY THEN INTO AND ALONG ATHLONE TO AND ALONG ATHLONE ROAD THOR AND ALONG ATHLONE OR AND ALONG ALBERT STREET INTO AND ALONG UNGENI ROAD, TURN AND ALONG ALBERT STREET INTO AND ALONG UNGENI ROAD, INTO AND ALONG ALBERT STREET INTO AND ALONG UNGENI ROAD, INTO AND ALONG SOLDIERS WAY BUS RANK INTO AND ALONG FIELD STREET, INTO AND ALONG ALBERT STREET INTO AND ALONG UNGENI ROAD, INTO AND ALONG ALBERT STREET INTO AND

PROPOSED ADDITIONAL AUTHORITY EXISTING ADDITIONAL AUTHORITY PASSENGERS AND THEIR PERSONAL EFFECTS FROM VERULAM BUS RANK TO MEER KALOO'S STORE ALONG NORTH COAST ROAD AND INANDA ROAD VIA BALDOE'S HOUSE AMOUTI BUS STOP AND RETURN.

EXTENSION FROM AMEERKALOO'S BUS DEPOT AT JUNCTION OF R98 AND D1652, TARRED ROAD P100 TO MTHETHWA'S KRAAL, UMZINYATHI MARKET, ROAD 718 FAVA SOCCER GROUND AT EGUGWINI, NYONI SCHOOL, QUADI COURT, SEMES STORE AT OGODWENI AREA TO AMEERKALOO'S BUS DEPOT VIA ROADS D1609, D1608, ZM625 AND D1652. ROUTE DESCRIPTION:

FROM MTHETHWA'S KRAAL SITUATED SOUTH AND WEST OF UMZINYATHI BIVER AND WEST OF TABBED BOAD P100 PROCEED SOUTH ALONG TARRED ROAD P100 AND AT UMZINYATHI MARKET TURN RIGHT INTO ROAD 718, ALONG ROAD 718 TO FAVA SOCCER GROUND NEAR ODLAWINI'S KRAAL AT EGUGWINI, TURN AROUND AND ALONG ROAD 718 TO P100 TURN RIGHT INTO ROAD P100 ALONG ROAD P100 TURN RIGHT INTO ROAD

AS AND WHEN REQUIRED. PERSONS WHO HAVE ORGANISED THEMSELVES INTO A GROUP AND THEIR PERSONAL EFFECTS: FROM POINTS WITHIN THE MAGISTERIAL DISTRICT OF INANDA AND NDWEDWE TO POINTS WITHIN THE REPUBLIC OF SOUTH AFRICA AND RETURN TO POINTS WITHIN THE MAGISTERIAL DISTRICT OF INANDA AND NDWEDWE. SUBJECT

TO THE EXPLICIT CONDITION THAT THE CONVEYANCE OF SUCH A GROUP OF PERSONS MAY ONLY BE UNDERTAKEN IF THE SAME GROUP OF PERSONS UNDERTAKE THE FORWARD AND THE RETURN JOURNEY AS A PARTY FOR THE EXCLUSIVE MUTUAL PURPOSE TO ATTEND ONE OR MORE OF THE FOLLOWING OCCASIONS:-

A WEDDING

A FUNERAL A BELIGIOUS GATHERING'A SPORTS MEETING FITHER AS COMETITORS OR AS SPECTATORS

A PICNIC OR ANY OTHER SIMILAR FORM OR ORGANISED AMUSEMENT OR RECREATION

BOUTE SCHEDULE

PASSENGERS AND THEIR PERSOANL EFFECTS FROM NKOSINATHI HIGH SCHOOL, WITHIN THE MAGISTERIAL DISTRICT OF NDWEDWE TO UMHLANGA ROCKS VIA LA LUCIA MALL WITHIN THE MAGISTERIAL DISTRICT OF INANDA, ALONG THE FOLLOWING ROUTE. FORWARD JOURNEY:

FORWARD JOURNEY: DEPART FROM NKOSINATHI HIGH SCHOOL PROCEED NORTH ALONG ZD1608 TO JUNCTION WITH ZM203 LEFT INTO ZM203 THEN PROCEED INTO ZM302, ALONG ZM302 TO JUNCTION WITH MR93 TURN RIGHT INTO MR93 LEFT INTO MR95 PROCEED INTO WESTHAM DRIVE (PHOENIX) ALONG WESTHAM DRIVE INTO LENHAM DRIVE, RIGHT INTO PHOENIX HIGHWAY, RIGHT INTO STONEBRIDGE DRIVE RIGHT INTO R102 LEFT INTO GLEN ANIL (OLD NORTH COAST ROAD) ALONG OLD NORTH COAST ROAD LEFT INTO SNEZEWOOD LANE, RIGHT GLEN ANIL STRET, LEFT INTO SAGEWOOD WAY, RIGHT INTO UMHLANGA ROCKS DRIVE, LEFT INTO ADDISON DRIVE, LEFT INTO WILLIAM CAMPBELL DRIVE, LEFT INTO ARMSTRONG AVENUE, RIGHT INTO FOREST DRIVE, (LINK ROAD) LEFT INTO RIDGE ROAD, RIGHT INTO LIGHTHOUSE ROAD LEFT INTO TANAGER WAY, LEFT INTO UMHLANGA ROCKS BUS RANK IN TANAGER WAY. SUBJECT TO THE RESTRICTION THAT NO PASSENGERS BE PICKED UP OR SET DOWN WITHIN THE BOUNDARIES OF PHOENIX.

PERSONS AND THEIR PERSONAL EFFECTS

ROM VERULAM BUS ROUTE, VERULAM (MAGISTERIAL DISTRICT OF INANDA) TO SOLDIERS WAY BUS RANK, DURBAN INWARD ROUTE

EBOM VEBUI AM BUS BANK TURN RIGHT INTO IRELAND STREET. ALONG IRELAND STREET TO JUNCTION WITH WICK STREET AND BOAD 93. TURN FROM VEHULAM BUS HANK TURN RIGHT INTO INELAND STREET, ALONG INELAND STREET TO JUNCTION WITH WICK STREET AND HOAD 93, TOHN RIGHT INTO ROAD 93 TO JUNCTION WITH ROAD 2, TURN LEFT INTO ROAD 2 AND PROCEED INTO AND ALONG ROAD 94 TO JUNCTION WITH WICK STREET (398) PROCEED SOUTH ON ROAD M4 (398) INTO AND ALONG M4 (398) INTO AND ALONG LEO BOYD HIGHWAY, CONTINUE ALONG LEO BOYD HIGHWAY INTO AND ALONG NORTHERN FREEWAY, RIGHT INTO ARGYLE ROAD, ALONG ARGYLE ROAD TURN LEFT INTO UMGENI ROAD, PROCEED ALONG UMGENI ROAD TO SOLIDERS WAY, RIGHT INTO QUEEN STREET, RIGHT INTO RUSSELL STREET LEFT INTO LEOPOLD STREET ALONG LEOPOLD STREET TURN RIGHT INTO WARWICK AVENUE THEN TURN RIGHT INTO ALICE STREET, ALONG ALICE STREET INTO OLD FORT ROAD, ALONG OLD



Department: Transport

GAZETTE LGKZNG38-2022-DEC

REGION: ALL

Province of KwaZulu-Natal

FORT ROAD, TURN RIGHT INTO SOLDIERS WAY INTO SOLDIERS WAY BUS RANK. OUTWARD BOUTE

FROM SOLDIERS WAY BUS RANK, TURN RIGHT INTO PRINCE EDWARD STREET, RIGHT INTO SOLDIERS WAY, RIGHT INTO QUEEN STREET, RIGHT ITNO RUSSELL STREET, LEFT INTO LEOPOLD STREET, RIGHT INTO WARWICK AVENUE, RIGHT INTO ALICE STREET, LEFT INTO ALBERT STREET, LEFT INTO UMGENI ROAD, RIGHT INTO ARGYLE ROAD, LEFT INTO NORTHERN FREEWAY INTO LEO BOYD HIGHWAY AND CONTINUE AS PER FORWARD JOURNEY. ALTERNATIVELY:

FROM SOLIDERS WAY BUS RANK FOLLOW FIELD STREET, ALBERT STREET, UMGENI ROAD, ARGYLE ROAD, NORTHERN FREEWAY, LEO BOYD HIGHWAY AND CONTINUE AS PER FORWARD JOURNEY. DISTANCE 32KM

FARE: R2:00 SINGLE ROUTE SCHEDULE: PASSENGERS AND THEIR PERSONAL EFFECTS FROM NKOSINATHI HIGH SCHOOL, WITHIN THE MAGISTERIAL DISTRICT OF NDWEDWE TO UMHLANGA ROCKS VIA LA LUCIA MALL WITHIN THE MAGISTERIAL DISTRICT OF INANDA, ALONG THE FOLLOWING ROUTE:

ROCKS VIA LA LUCIA MALL WITHIN THE MAGISTERIAL DISTRICT OF INANDA, ALONG THE FOLLOWING ROUTE: FORWARD JOURNEY: DEPART FROM NKOSINATHI HIGH SCHOOL PROCEED NORTH ALONG ZD1608 TO JUNCTION WITH ZM203, LEFT INTO ZM203 THEN PROCEED INTO ZM302 ALONG ZM302 TO JUNCTION WITH MR93, TURN RIGHT INTO MR93 LEFT INTO MR95 PROCEED INTO WESTHAM DRIVE (PHOENIX) ALONG WESTHAM DRIVE INTO LENHAM DRIVE, RIGHT INTO PHOENIX HIGHWAY, RIGHT INTO SNEEZEWOOD LANE RIGHT GLEN ANIL STREET, LEFT INTO GLEN ANIL (OLD NORTH COAST ROAD) ALONG OLD NORTH COAST ROAD LEFT INTO SNEEZEWOOD LANE RIGHT GLEN ANIL STREET, LEFT INTO ARMSTRONG AVENUE, RIGHT INTO UMHLANGA ROCKS DRIVE LEFT INTO ADDISON DEIVE LEFT INTO WILLAIM CAMPBELL DRIVE, LEFT INTO ARMSTRONG AVENUE, RIGHT INTO FOREST DRIVE (LINK ROAD) LEFT INTO RIDGE ROAD RIGHT INTO LIGHTHOUSE ROAD LEFT INTO TANAGER WAY LEFT INTO UMHLANGA ROCKS BUS RANK IN TANAGER WAY. RETURN JOURNET:

FROM UMHLANGA ROCKS BUS RANK IN TANAGER WAY LEFT INTO TANAGER WAY RIGHT INTO LAGOON DRIVE, RIGHT INTO LIGHTHOUSE ROAD LEFT INTO RIDGE ROAD RIGHT INTO FORREST DRIVE (LINK ROAD) TO ARMSTRONG AVENUE LEFT INTO ARMSTRONG AVENUE RIGHT INTO WILLIAM CAMPBELL DRIVE LEFT INTO ADDISON DRIVE THEN AS PER FORWARD ROUTE IN REVERSE.

SUBJECT TO THE RESTRICTION THAT NO PERSONS BE PICKED UP OR SET DOWN WITHIN THE BOUNDARIES OF PHOENIX.

5		transport		GAZETTE
2		Transport		LGKZNG38-2022-DEC REGION: ALL
	AND AND	Province of KwaZulu-Natal		
)	Applicant: AME ID NO. 1988/009		2) 4)	Gazette Number: LGKZNG38-2022-DEC Applicant Address: P.O. BOX 19
)	Association: NC	e Holder: NOT APPLICABLE	6)	VERULAM 4340 Existing Licence Holder Address:
,	ID NO. NOT APF	LICABLE	-,	NOT APPLICABLE
)	Type of applicat	ion: NEW OPERATING LICENCE	8)	Operating Licence Number: 1297881
)	Vehicle Type: B		10)	1 X 38 (SEATED) + 33 (STANDING)
1) 2.1		WENI AND ILEMBE 57 - VARIOUS BUS ROUTES – AMEER KALOO AND SONS		
	ALONG COTTON TURN RIGHT AL ALONG ROAD 2 LEO BOYD HIGH STREET, CONTI WAYINTO SOLD ALBERT STREE NORTHERN FRE TOTAL DISTANC FORWARD JOUF FROM VERULAM ROAD, TANAGAI HIGHWAY (N2) I DRIVE TURN LE RETURN JOURN FROM VERULAM ACROSS NATIOI (R627) AND PRC IRELAND STREE SUBJECT TO TH VERULAM NOP, PASSENGERS A ROUTE DESCRIII FROM EKUPHAF PASSING INAND TURN INTO IREL RANK AND RETI SUBJECT TO TH SUBJECT TO TH GROUPOF PERS OR MORE OF TT (I) A WEDDING (III) A FUNERAL (IIII) A RELIGIOUS (IV) A SPORTS N (V) A PICNIC OR	IWOOD DRIVE TO JUNCTION WITH MADRONA DRIVE, TJ ONG COTTONWOOD DRIVE TO JUNCTION WITH ROAD 3 AND PROCEED INTO AND ALONG ROAD 94 TO JUNCTIO WAY, CONTINUE ALONG LEO BOYD HIGHWAY INTO ANN NUE ALONG STANGER STREET INTO ALONG PRINCE AL IERS WAY BUS RANK AND RETURN FROM BUS RANK AL FINTO AND ALONG OLD FORT ROAD, CONTINUE ALONG WAY INTO AND ALONG LEO BOYD HIGHWAY AND CO WAY INTO AND ALONG LEO BOYD HIGHWAY AND CO WAY INTO AND ALONG LEO BOYD HIGHWAY AND CO WAY (UMHLANGA ROCKS TERMINUS) LAGOON DRIVE TO UMHLANGA ROCKS DRIVE (ROAD 92) PROCEED AC FT INTO WILLIAMG AROCKS DRIVE (ROAD 92) PROCEED ALON FY UMHLANGA ROCKS DRIVE (ROAD 92) PROCEED ALON WALL TERMINUS TO VERULAM BUS RANK VIA WILLIAM VAL HIGHWAY (N2) SPUR INTO UMHLANGA ROCKS VIA I CEED ALONG MAIN ROAD 398 (R627), NATIONAL HIGHW T. E CONDITIONS THAT ON THE FORWARD TRIPS BETWEI THE INTERSECTION OF THE NATIONAL HIGHWAY N2 AN ASSENGERS SHALL BE PICKED UP BETWEEN THE SAID ND THEIR PERSONAL EFFECTS: FROM EKUPHAKAMEN TION: SAMENI STORE SITUATED ON ROAD 93, 3.5KILOMETERS A POLICE STATION, TAFULENI, WYLD MEMORIAL SCHO AND STREET ALONG IRLEAND STREET CROSS OVER T JRN TO EKUPHAKAMENI STORE AS ON THE FORWARD ND THE RETURN TRIP TO EKUPHAKAMENI STORE NO PA HAVEORGANISED THEMS AND THE FORWARD TRIPS TO VERULAM N THE RETURN TRIP TO EKUPHAKAMENI STORE NO PA HAVEORGANISED THEMS WITH NA NAREA WITH A RADIU E SZPLICIT CONDITION THAT TO NFORWARD TRIPS TO VERULAM N THE RETURN TRIP TO EKUPHAKAMENI STORE NO PA HAVEORGANISED THEMSELVES INTO A GROUP AND TI I BUS RANK TO POINTS WITHIN AN AREA WITH A RADIU E SZPLICIT CONDITION THAT THE CONVEYANCE OF SL SONS UNDERTAKE THE FORWARD AND THE RETURN JC IE FOLLOWING OCCASIONS: S GATHERING IEETING, EITHER AS COMPETITORS OR AS SPECTATOF ANY OTHER SIMILAR FORM OF ORGANISED AMUSEME ILE:	JRN RIGHT A 33, TURN RIGHT A 33, TURN RIGHT A 33, TURN RIGHT NWITH ROAD D ALONG NC FRED STREE LONG SOLDII 3 OLD FORT NTINUE AS F ROAD MR96 , OCEAN WA ROAD WA	, NATIONAL HIGHWAY (N2), MAIN ROAD 398 (R627), LIGHTHOUSE Y, RIDGE ROAD, LIGHTHOUSE ROAD, ACROSS NATIONAL 9 44 AND TURN LEFT INTO ADDISON DRIVE, ALONG ADDISON D TO THE TERMINUS AT LA LUCIA MALL. RIVE, ADDISON DRIVE, UMHLANGA ROCKS DRIVE 9ROAD 92) TIONED IN FORWARD JOURNEY, RETURN TO MAIN ROAD 398 AD MR96, ROAD 79 AND IRELAND STREET TO TERMINUS IN A AND LA LUCIA MALL NO PASSENGERS BE SET DOWN BETWEEN Y AND ON THE RETURN TRIPS BETWEEN LA LUCIA MALL AND DN POINT AND VERULAM. VERULAM BUS RANK AND RETURN. IDA POLICE STATION PROCEED NORTH EAST ALONG R93, STORE, CHUBBY'S GARAGE, CROSS OVER R102 (ROAD 2/1) THEN T AND CONTINUE ALONG IRELAND STREET INTO VERULAM BUS GERS BE SET DOWN AT OR BEFORE REACHING INANDA POLICE BE PICKED UP AT OR AFTER PASSING INANDA POLICE STATION. NAL EFFECTS: NE HUNDRED AND SIXTY) KILOMETERS FROM VERULAM BUS RANK P OF PERSONS MAY ONLY BE UNDERTAKEN IF THE SAME A PARTY FOR THE EXCLUSIVE MUTUAL PURPOSE TO ATTEND ONE
	CHUBBY'S GARA ROUTE SCHEDU PASSENGERS A	AGE, BALDEO'S HOUSE, VERULAM. JLE: ND THEIR EPRSONAL EFFECTS:		AM BUS RANK VIA PUCKREE'S STORE, K.P NAICKERS STORE, D INANDA ROAD VIA BALDEO'S HOUSE, AMAOUTI BUS STOP AND
	ROUTE SCHEDU	ND THEIR PERSONAL EFFECTS BETWEEN VERULAM AN	ND LA LUCIA	VIA UMHLANGA ROCKS ALONG THE FOLLOWING ROUTE:
	PASSENGERS A	ND THEIR PERSONAL EFFECTS FROM VERULAM BUS R OE'S HOUSE, AMOUTI BUS STOP AND RETURN.	ANK TO AME	EERKALLO'S STORE ALONG NORTH COAST ROAD AND INANDA
	PASSENGERS A NAICKERS STOP PROPOSED ADD EXISTING AUTH FROM VERULAN	ND THEIR PERSONAL EFFECTS: AMEERKALLO'S STORE TE CHUBBY GARAGE, BALDOE'S HOUSE VERULAM STA DITIONAL AUTHORITY DRITY	TION AND RE	AM BUS RANK, VIA HARIPARSADH'S STORE, PARUK'S STORE, K.P ETURN ALL VIA INANDA ROAD. ND STREET, ROAD 79, ROAD MR96, NATIONAL HIGHWAY N2, ROAD
	PROPOSED ADD ROUTE 1: FROM FROM VERULAM (OLD NORTH CO RANK TO ARRIV NORTH TURN L SET DOWN PAS LEFT INTO SLIP!	DITIONAL AUTHORITY I VERULAM BUS RANK TO UMHLANGA ROCKS VIA OTTA I BUS RANK TURN RIGHT INTO IRELAND STREET ALONG DAST ROAD) TO ARRIVE AT OTTAWA, PICK UP PASSENG E AT JUNCTION R102, PHOENIX HIGHWAY AND M41, TU EFT INTO SLIPWAY TO SIBAYA DRIVE, ALONG SIBAYA D SENGERS, TURN AROUND TO ARRIVE AT SIBAYA DRIVE	AWA, SIBAYA G IRELAND S GERS IN OTT, RN LEFT INT DRIVE ENTEF E, ALONG SIE LEFT TO SLIF	TREET PROCEED INTO M27, ALONG M27, TURN RIGHT INTO R79 AWA AT BUS STOPS AND CONTINUE ALONG OL NORTH COAST O M41, ALONG M41 TURN LEFT INTO N2 NORTH BOUND, ALONG N2 RIGHT INTO SIBAYA CASINO BUS PARKING AREA, PICK UP AND BAYA DRIVE ARRIVE AT N2 SOUTH BOUND, ALONG N2 SOUTH TURN WAY INTO UMHLANGA ROCKS DRIVE, TURN LEFT INTO



Department: Transport Province of KwaZulu-Natal

GAZETTE LGKZNG38-2022-DEC

REGION: ALL

LIGHTHOUSE ROAD, ALONG LIGHTHOUSE ROAD TURN LEFT INTO TANAGER WAY, ALONG TANAGER WAY INTO UMHLANGA ROCKS BUS RANK IN TANAGER WAY, RETURN TO VERULAM BUS RANK VIA TANAGER WAY RIGHT INTO LAGOON DRIVE RIGHT INTO LIGHTHOUSE ROAD AND CONTINUE AS PER FORWARD JOURNEY. ROUTE 2

FROM VEBULAM BUS BANK TO UMHLANGA BOCKS VIA M27 M4 SIBAYA GATEWAY AND BETURN

FROM VERULAM BUS HAINK TO UMILLANGA HOCKS VIA M27, M4, SIBAYA, GATEWAY AND HETOHN. FROM VERULAM BUS RANK TURN RIGHT INTO IRELAND STREET, ALONG IRELAND STREET PROCEED INTO M27, ALONG M27 TURN RIGHT INTO M4, ALONG M4 TURN RIGHT INTO SIBAYA DRIVE, ALONG SIBAYA DRIVE TURN LEFT INTO SIBAYA CASINO BUS PARKING AREA. PICK UP AND SET DOWN PASSENGERS, TURN AROUND TO ARRIVE AT SIBAYA DRIVE, TURN LEFT INTO SIBAYA DRIVE TO ARRIVE AT N2 SOUTH BOUND, ALONG N2 SOUTH TURN LEFT INTO SIJPWAY TO M41, TURN LEFT INTO M41, ALONG M41 TURN LEFT INTO SIJPWAY TO UMHLANGA ROCKS DRIVE, ALONG UMHLANGA ROCKS DRIVE AT GATEWAY SET DOWN PASSENGERS AT BUS STOPS AND PROCEED TO LIGHTHOUSE ROAD, ALONG LIGHTHOUSE ROAD TURN LEFT INTO TANAGER WAY, ALONG TANAGER WAY, INTO UMHLANGA ROCKS BUS RANK IN TANAGER WAY RETURN TO VERULAM BUS RANK VIA TANAGER WAY RIGHT INTO LAGOON DRIVE, RIGHTHOUTS LIGHTHOUSE ROAD AND CONTINUE AS PER FORWARD IN URINERS. WAY RIGHT INTO LAGOON DRIVE, RIGHT INTO LIGHTHOUSE ROAD AND CONTINUE AS PER FORWARD JOURNEY CHARTER SERVICE:

FROM SUB 116 OF FARM INANDA TO 818 TO A PRE-ARRANGED PICK-UP POINT WITHIN THE METROPOLITAN AREA OF ETHEKWINI AND FROM SUCH POINTS TO POINTS WITHIN THE REPUBLIC OF SOUTH AFRICA AND RETURN PERSONS AND THEIR PERSONAL EFFECTS:

FROM TRENANCE PARK PHASE 3, TRENANCE PARK PHASE 1, MOUNTVIEW TOWNSHIP VERULAM TO SOLDIERS WAY BUS RANK IN DURBAN

FROM TREMANCE PARK PHASE 3, THEMAINCE PARK PHASE 1, MOUNT VIEW TOWISTIFF VENDAMING SOLDIENS WAT DOS TRAINING DOTION. ROUTE DESCRIPTION: FROM BUS STOP OPPOSITE HOUSE NUMBER 13, COTTONWOOD DRIVE, TRENANCE PARK PHASE 3, VERULAM, MAGISTERIAL DISTRICT OF INANDA, PROCEED ALONG COTTONWOOD DRIVE TO JUNCTION WITH MADRONA DRIVE, TURN RIGHT ALONG MADRONA DRIVE TO JUNCTION WITH COTTONWOOD DRIVE, TURN RIGHT INTO COTTONWOOD DRIVE, ALONG COTTONWOOD DRIVE TURN RIGHT INTO LINK ROAD, PROCEED ALONG LINK ROAD INTO TRENANCE DRIVE, TURN RIGHT INTO MARULA CIRCLE, ALONG MARULA CIRCLE PROCEED SOUTH THEN EAST AND THEN NORTH AND WEST TO JUNCTION WITH MADULA CIRCLE THEN TURN RIGHT INTO MARULA CIRCLE ALONG MARULA CIRCLE ALONG BOAD 16, ALONG ROAD INTO TRENANCE DRIVE, DIGNE ALONG CONVECTION RIGHT INTO ROAD 16 ALONG ROAD 16, ALONG ROAD INTO TRENANCE DOING DIGNE ALONG CONVECTION RIGHT INTO ROAD 16, ALONG ROAD 16, LONG ROAD 16, ALONG ROAD 16, TURN INTO MARULA CIRCLE ALONG MARULA CIRCLE ALONG DAD 16, ALONG ROAD 16, ALONG ROAD 16, ALONG DOING DIGNE TURN RIGHT INTO ROAD 16, ALONG ROAD 16, ALONG ROAD 16, ALONG ROAD 16, TURN RIGHT INTO MARULA CIRCLE ALONG DAD 16, ALONG ROAD 16, ALONG ROAD 16, ALONG ROAD 16, ALONG ROAD 16, TURN RIGHT INTO MARULA CIRCLE ALONG MARULA CIRCLE ALONG DAD 16, ALONG ROAD 16, ALONG ROAD 16, ALONG ROAD 16, TURN RIGHT INTO MARULA CIRCLE ALONG MARULA CIRCLE ALONG DAD 16, ALONG ROAD 16, ALONG ROAD 16, ALONG ROAD 16, TURN RIGHT INTO MARULA CIRCLE ALONG DAD 16, ALONG ROAD 1 MAPLE DRIVE TURN LEFT INTO TRENANCE DRIVE, ALONG TRENANCE DRIVE TURN RIGHT INTO ROAD 16 ALONG ROAD 16, ALONG ROAD 16 TURN RIGHT MR 93 ALONG MR93 TURN RIGHT INTO JACARANDA DRIVE (MOUNT VIEW TOWNSHIP), ALONG JACARANDA DRIVE TURN LEFT INTO BRIDGEFORD DRIVE, ALONG BRIDGEFORD DRIVE TURN LEFT INTO KATZKOP DRIVE, ALONG KATZKOP DRIVE TURN LEFT INTO AMORA DRIVE, ALONG BRIDGEFORD DRIVE, ALONG BRIDGEFORD DRIVE TURN LEFT INTO KATZKOP DRIVE, ALONG KATZKOP DRIVE TURN LEFT INTO AMORA DRIVE, ALONG AMORO DRIVE TURN LEFT INTO OLEANDER DRIVE TURN LEFT INTO AMORA DRIVE, ALONG GATZKOP DRIVE TURN LEFT INTO AMORA DRIVE, ALONG TURN RIGHT INTO TODD STREET, ALONG TURN RIGHT INTO JACARANDER DRIVE (BRINDHAVEN TOWNSHIP) ALONG ROSEMARY DRIVE TURN RIGHT INTO ADA DANG TURN RIGHT INTO TODD STREET, ALONG IRLAND STREET PROCEED SOUTH INTO R79 ALONG R79 (OLD NORTH COAST ROAD) TURN RIGHT INTO ADA DANG NORTHERN FREEWAY THEN LEFT INTO SUPWAY TO JUNCTION WITH ATHLONE DRIVE, TURN RIGHT INTO ADA DANG NORTHERN FREEWAY THEN LEFT INTO SUPWAY TO JUNCTION WITH ATHLONE DRIVE, TURN RIGHT INTO ATHLONG ONG ATHLONG DRIVE LEFT INTO NMR AVENUE, ALONG NMR AVENUE TURN RIGHT INTO ANT ALONG AD, ALONG MORENI ROAD THEN INTO SUPWAY TO JUNCTION WITH ATHLONE DRIVE, TURN RIGHT INTO ATHLONE DRIVE, ALONG MALONG AND ALONG ATHLONG DRIVE LEFT INTO NMR AVENUE, ALONG NMR AVENUE TURN RIGHT INTO AND ALONG ATHLONG DRIVE LEFT INTO NMR AVENUE, ALONG NMR AVENUE TURN RIGHT INTO AND ALONG ATHLONE DRIVE LEFT INTO NMR AVENUE, ALONG NMR AVENUE TURN RIGHT INTO AND ALONG ATHLONE DRIVE LEFT INTO NMR AVENUE, ALONG NMR AVENUE TURN RIGHT INTO AND ALONG ATHLONE DRIVE LEFT INTO NMR AVENUE, ALONG NMR AVENUE TURN RIGHT INTO AND ALONG ATHLONE DRIVE LEFT INTO AND ALONG UMGENI ROAD THEN INTO SUDIERS TO AND ALONG MRA AVENUE INTO AND ALONG ATHLONE DRIVE LEFT INTO AND ALONG UNGENI ROAD THEN INTO SUDIERS WAY THEN INTO AND ALONG ATHLONE DRIVE, NORTH COAST ROAD INTO AND ALONG UMGENI ROAD INTO AND ALONG ALBERT TROAD INTO AND ALONG MRA AVENUE INTO AND ALONG ATHLONE DRIVE INTO AND ALONG UNGENI ROAD PROCEED INTO SUDIERS WAY THEN INTO AND ALONG UNGENI ROAD, INTO AND ALONG THE COAST ROAD, TURN RIGHT INTO SLIPWAY TO JUNCTION WITH N2 AND TURN LEFT INTO SLIPWAY TO JUNCTION WITH ROAD 94

PROPOSED ADDITIONAL AUTHORITY EXISTING ADDITIONAL AUTHORITY PASSENGERS AND THEIR PERSONAL EFFECTS FROM VERULAM BUS RANK TO MEER KALOO'S STORE ALONG NORTH COAST ROAD AND INANDA ROAD VIA BALDOE'S HOUSE AMOUTI BUS STOP AND RETURN.

EXTENSION FROM AMEERKALOO'S BUS DEPOT AT JUNCTION OF R98 AND D1652, TARRED ROAD P100 TO MTHETHWA'S KRAAL, UMZINYATHI MARKET, ROAD 718 FAVA SOCCER GROUND AT EGUGWINI, NYONI SCHOOL, QUADI COURT, SEMES STORE AT OGODWENI AREA TO AMEERKALOO'S BUS DEPOT VIA ROADS D1609, D1608, ZM625 AND D1652. ROUTE DESCRIPTION:

FROM MTHETHWA'S KRAAL SITUATED SOUTH AND WEST OF UMZINYATHI BIVER AND WEST OF TABBED BOAD P100 PROCEED SOUTH ALONG TARRED ROAD P100 AND AT UMZINYATHI MARKET TURN RIGHT INTO ROAD 718, ALONG ROAD 718 TO FAVA SOCCER GROUND NEAR ODLAWINI'S KRAAL AT EGUGWINI, TURN AROUND AND ALONG ROAD 718 TO P100 TURN RIGHT INTO ROAD P100 ALONG ROAD P100 TURN RIGHT INTO ROAD THATAC AT EXEGUINI, TORN AROUND AND AND AND AND AND ADING HOAD 718 TO FIDO TORN HIGHT INTO HOAD FIDO ADD ALONG HOAD FIDO TORN HIGHT INTO HOAD DID D1613, ALONG D1613 TO NYONI SCHOOL, TURN AROUND AND ALONG D1613 TO ROAD F100 RIGHT INTO D100 AND ALONG P100 TURN RIGHT INTO D1607 PASSING QADI COURT TURN RIGHT INTO P100 TO SEMES STORE TURN LEFT CROSS OVER BRIDGE INTO D1609 TO JUNCTION WITH D1608 LEFT INTO D1608 ALONG D1608 PROCEED INTO ZM695 TO JUNCTION WITH D1652 TURN RIGHT INTO D1652 TO JUNCTION WITH D1608 AMEERKALOO'S BUS DEPOT, TURN RIGHT INTO R98 ALONG P88 TURN LRFT INTO R93 (M27) ALONG M27 (R93) CROSS OVER R102 TURN LEFT INTO IRELAND STREET, ALONG IRELAND STREET TURN LEFT INTO VERULAM BUS RANK, RETURN AS PER FORWARD JOURNEY. AS AND WHEN REQUIRED.

AS AND WHEN REQUIRED. PERSONS WHO HAVE ORGANISED THEMSELVES INTO A GROUP AND THEIR PERSONAL EFFECTS: FROM POINTS WITHIN THE MAGISTERIAL DISTRICT OF INANDA AND NDWEDWE TO POINTS WITHIN THE REPUBLIC OF SOUTH AFRICA AND RETURN TO POINTS WITHIN THE MAGISTERIAL DISTRICT OF INANDA AND NDWEDWE.

SUBJECT TO THE EXPLICIT CONDITION THAT THE CONVEYANCE OF SUCH A GROUP OF PERSONS MAY ONLY BE UNDERTAKEN IF THE SAME GROUP OF PERSONS UNDERTAKE THE FORWARD AND THE RETURN JOURNEY AS A PARTY FOR THE EXCLUSIVE MUTUAL PURPOSE TO ATTEND ONE OR MORE OF THE FOLLOWING OCCASIONS:-

A WEDDING

A FUNERAL A BELIGIOUS GATHERING'A SPORTS MEETING FITHER AS COMETITORS OR AS SPECTATORS

A PICNIC OR ANY OTHER SIMILAR FORM OR ORGANISED AMUSEMENT OR RECREATION

BOUTE SCHEDULE

PASSENGERS AND THEIR PERSOANL EFFECTS FROM NKOSINATHI HIGH SCHOOL, WITHIN THE MAGISTERIAL DISTRICT OF NDWEDWE TO UMHLANGA ROCKS VIA LA LUCIA MALL WITHIN THE MAGISTERIAL DISTRICT OF INANDA, ALONG THE FOLLOWING ROUTE. FORWARD JOURNEY:

FORWARD JOURNEY: DEPART FROM NKOSINATHI HIGH SCHOOL PROCEED NORTH ALONG ZD1608 TO JUNCTION WITH ZM203 LEFT INTO ZM203 THEN PROCEED INTO ZM302, ALONG ZM302 TO JUNCTION WITH MR93 TURN RIGHT INTO MR93 LEFT INTO MR95 PROCEED INTO WESTHAM DRIVE (PHOENIX) ALONG WESTHAM DRIVE INTO LENHAM DRIVE, RIGHT INTO PHOENIX HIGHWAY, RIGHT INTO STONEBRIDGE DRIVE RIGHT INTO R102 LEFT INTO GLEN ANIL (OLD NORTH COAST ROAD) ALONG OLD NORTH COAST ROAD LEFT INTO SNEZEWOOD LANE, RIGHT GLEN ANIL STRET, LEFT INTO SAGEWOOD WAY, RIGHT INTO UMHLANGA ROCKS DRIVE, LEFT INTO ADDISON DRIVE, LEFT INTO WILLIAM CAMPBELL DRIVE, LEFT INTO ARMSTRONG AVENUE, RIGHT INTO FOREST DRIVE, (LINK ROAD) LEFT INTO RIDGE ROAD, RIGHT INTO LIGHTHOUSE ROAD LEFT INTO TANAGER WAY, LEFT INTO UMHLANGA ROCKS BUS RANK IN TANAGER WAY. SUBJECT TO THE RESTRICTION THAT NO PASSENGERS BE PICKED UP OR SET DOWN WITHIN THE BOUNDARIES OF PHOENIX.

PERSONS AND THEIR PERSONAL EFFECTS

FROM VERULAM BUS ROUTE, VERULAM (MAGISTERIAL DISTRICT OF INANDA) TO SOLDIERS WAY BUS RANK, DURBAN INWARD ROUTE:

EBOM VEBUI AM BUS BANK TURN RIGHT INTO IRELAND STREET. ALONG IRELAND STREET TO JUNCTION WITH WICK STREET AND BOAD 93. TURN FROM VEHULAM BUS HANK TURN RIGHT INTO INELAND STREET, ALONG INELAND STREET TO JUNCTION WITH WICK STREET AND HOAD 93, TOHN RIGHT INTO ROAD 93 TO JUNCTION WITH ROAD 2, TURN LEFT INTO ROAD 2 AND PROCEED INTO AND ALONG ROAD 94 TO JUNCTION WITH WICK STREET (398) PROCEED SOUTH ON ROAD M4 (398) INTO AND ALONG M4 (398) INTO AND ALONG LEO BOYD HIGHWAY, CONTINUE ALONG LEO BOYD HIGHWAY INTO AND ALONG NORTHERN FREEWAY, RIGHT INTO ARGYLE ROAD, ALONG ARGYLE ROAD TURN LEFT INTO UMGENI ROAD, PROCEED ALONG UMGENI ROAD TO SOLIDERS WAY, RIGHT INTO QUEEN STREET, RIGHT INTO RUSSELL STREET LEFT INTO LEOPOLD STREET ALONG LEOPOLD STREET TURN RIGHT INTO WARWICK AVENUE THEN TURN RIGHT INTO ALICE STREET, ALONG ALICE STREET INTO OLD FORT ROAD, ALONG OLD



Department: Transport

GAZETTE LGKZNG38-2022-DEC

REGION: ALL

Province of KwaZulu-Natal

FORT ROAD, TURN RIGHT INTO SOLDIERS WAY INTO SOLDIERS WAY BUS RANK. OUTWARD BOUTE

FROM SOLDIERS WAY BUS RANK, TURN RIGHT INTO PRINCE EDWARD STREET, RIGHT INTO SOLDIERS WAY, RIGHT INTO QUEEN STREET, RIGHT ITNO RUSSELL STREET, LEFT INTO LEOPOLD STREET, RIGHT INTO WARWICK AVENUE, RIGHT INTO ALICE STREET, LEFT INTO ALBERT STREET, LEFT INTO UMGENI ROAD, RIGHT INTO ARGYLE ROAD, LEFT INTO NORTHERN FREEWAY INTO LEO BOYD HIGHWAY AND CONTINUE AS PER FORWARD JOURNEY. ALTERNATIVELY:

FROM SOLIDERS WAY BUS RANK FOLLOW FIELD STREET, ALBERT STREET, UMGENI ROAD, ARGYLE ROAD, NORTHERN FREEWAY, LEO BOYD HIGHWAY AND CONTINUE AS PER FORWARD JOURNEY. DISTANCE 32KM

FARE: R2:00 SINGLE ROUTE SCHEDULE: PASSENGERS AND THEIR PERSONAL EFFECTS FROM NKOSINATHI HIGH SCHOOL, WITHIN THE MAGISTERIAL DISTRICT OF NDWEDWE TO UMHLANGA ROCKS VIA LA LUCIA MALL WITHIN THE MAGISTERIAL DISTRICT OF INANDA, ALONG THE FOLLOWING ROUTE:

ROCKS VIA LA LUCIA MALL WITHIN THE MAGISTERIAL DISTRICT OF INANDA, ALONG THE FOLLOWING ROUTE: FORWARD JOURNEY: DEPART FROM NKOSINATHI HIGH SCHOOL PROCEED NORTH ALONG ZD1608 TO JUNCTION WITH ZM203, LEFT INTO ZM203 THEN PROCEED INTO ZM302 ALONG ZM302 TO JUNCTION WITH MR93, TURN RIGHT INTO MR93 LEFT INTO MR95 PROCEED INTO WESTHAM DRIVE (PHOENIX) ALONG WESTHAM DRIVE INTO LENHAM DRIVE, RIGHT INTO PHOENIX HIGHWAY, RIGHT INTO SNEEZEWOOD LANE RIGHT GLEN ANIL STREET, LEFT INTO GLEN ANIL (OLD NORTH COAST ROAD) ALONG OLD NORTH COAST ROAD LEFT INTO SNEEZEWOOD LANE RIGHT GLEN ANIL STREET, LEFT INTO ARMSTRONG AVENUE, RIGHT INTO UMHLANGA ROCKS DRIVE LEFT INTO ADDISON DEIVE LEFT INTO WILLAIM CAMPBELL DRIVE, LEFT INTO ARMSTRONG AVENUE, RIGHT INTO FOREST DRIVE (LINK ROAD) LEFT INTO RIDGE ROAD RIGHT INTO LIGHTHOUSE ROAD LEFT INTO TANAGER WAY LEFT INTO UMHLANGA ROCKS BUS RANK IN TANAGER WAY. RETURN JOURNET:

FROM UMHLANGA ROCKS BUS RANK IN TANAGER WAY LEFT INTO TANAGER WAY RIGHT INTO LAGOON DRIVE, RIGHT INTO LIGHTHOUSE ROAD LEFT INTO RIDGE ROAD RIGHT INTO FORREST DRIVE (LINK ROAD) TO ARMSTRONG AVENUE LEFT INTO ARMSTRONG AVENUE RIGHT INTO WILLIAM CAMPBELL DRIVE LEFT INTO ADDISON DRIVE THEN AS PER FORWARD ROUTE IN REVERSE.

SUBJECT TO THE RESTRICTION THAT NO PERSONS BE PICKED UP OR SET DOWN WITHIN THE BOUNDARIES OF PHOENIX.

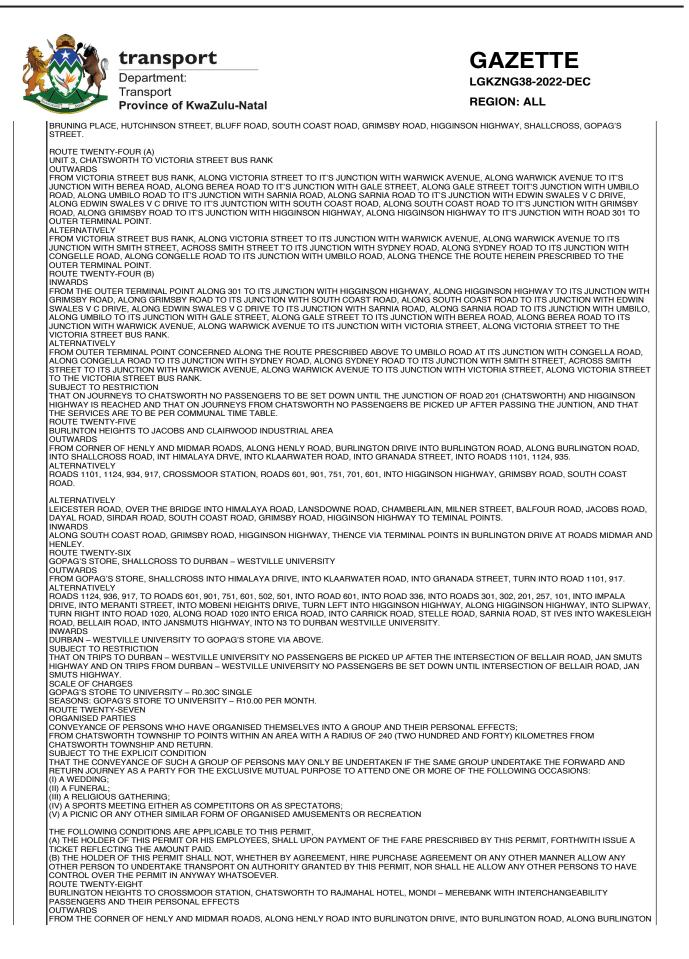
1	1					
		transport	_		GAZETTE	
9		Department: Transport			LGKZNG38-2022-DEC	
~	ALANKAR ANN	Province of KwaZulu-Na	tal		REGION: ALL	
1)	Application Nun	nber: APP0145298		2)	Gazette Number: LGKZNG38-2022-DEC	
3)	Applicant: R BH ID NO. 80030650 Association: NC	064087		4)	Applicant Address: P.O. BOX21609 BLUFF	
5)	Existing Licence	e Holder: NOT APPLICABLE PLICABLE		6)	4036 Existing Licence Holder Address: NOT APPLICABLE	
7)		tion: NEW OPERATING LICENCE	Ξ	8)	Operating Licence Number: 1325858	
9) 11)	Vehicle Type: B	US WENI AND ILEMBE		10)	1 X 36+ (SEATED) + 0 (STANDING)	
12.1		58 - VARIOUS BUS ROUTES – M C M	OODLEY STORE, SHALLC	ROSS T		
	INNER: NEAR M OUTER: RAJMAH OUTWARDS M C MOODLEY'S		SS HAL HOTEL), MEREBANK. DADS 934, 917, ALONG ROA	AD 917,	, ACROSS HIGGINSON HIGHWAY INTO ROADS 601,901, 751, 701 REN'S CLINIC AND CITY TREAUSURER'S OFFICE), THEN RETU	
	ALÓNG ROADS STREET, MOBEN ALTERNATIVELY	1012, 1009, ACROSS HIĞĞINSON HI NI HEIGHTSDRIVE, INTO HIGGINSON (GHWAY INTO ROADS 301, N HIGHWAY, GRIMSBY ROA	302, 20 [.] AD, SOL	01, 257, ROAD 101, ALONG 101 INTO IMPALA DRIVE, MERANTI	RIN
		D, RAJMAHAL ROAD TO TERMINAL				
	ALTERNATIVELY					_
	SHALLCROSS ROUTE TWO	OAD TO GRIMSBY ROAD, HIGGINSC	ON HIGHWAY, THENCE VIA	OUTW	VARDS ROUTE TO TERMINAL POINT AT M C MOODLEYS STORE	=,
		TATION, CHATSWORTH TO RAJMAH	IAL HOTEL, MEREBANK:			
	INTO ROADS 60 HIGHWAY INTO TURN BACK AT I ROAD 301 TO BA HAVENSIDE STA	1, 336 (R.K. KHANS HOSPITAL), CHA ROAD 1020, ALONG ROAD 1020 INT ROAD 1012, THEN INTO ROAD 1009, AYVIEW STATION, ALONG 301 INTO INTON INTO IMPALA DRIVE, THEN IN ROAD, MEREBANK RAILWAY STATIC	TSGLEN STATION, ROAD (O ROAD 1009, ALONG ROA ALONG ROAD 1009 INTO 302, ALONG ROAD 302, IN TO MERANTI STREET, MO	336, INT AD 1009 ROAD 1 TO ROA	SON HIGHWAY INTO ROADS 601, 901, 751, 701, 601, 502, 501, TT TO ROAD 301, WESTCLIFFE STATION, ACROSS HIGGINSON 9 (CHILDREN'S CLINIC AND CITY TREAUSURER'S OFFICE), THE 1020, ALONG ROAD 1020 ACROSS HIGGINSON HIGHWAY INTO AD 201, INTO ROADS 257, ROAD 101, ALONG ROAD 101 TO 14IGHTS DRIVE INTO HIGGINSON HIGHWAY, GRIMSBY ROAD,	
	(LEICESTER RO.	AD) PENDLEBURY ROAD, OVER THI DRIVE, MONDI PAPER, RAJMAHAL R), INTO DHARWAR ROAD, BIKANER ROAD, BADULLA ROAD, RAJMAHAL HOTEL.	
	FROM VARIOUS RAJMAHAL HOT MOBENI HEIGHT		B TERMINUS TO CHATSGI TO WESTCLIFF STATION	EN STA		/ICE.
	UNIT 1 TERMINU UNIT 2 TERMINU	JS TO BAYVIEW STATION UNIT 5 B JS TO BAYVIEW STATION UNIT 5 B	TERMINUS TO CHATSGLE	N STAT DR STA	TION ATION	
	UNIT 3A TERMIN UNIT 3A TERMIN UNIT 3B TERMIN	JS TO WESTCLIFFE STATION UNIT 6 IUS TO BAYVIEW STATION UNIT 6/7. IUS TO WESTCLIFFE STATION UNIT IUS TO WESTCLIFFE STATION SHAI	9 TERMINUS TO CHATSGI 11 TO CROSSMOOR STAT	LEN STA	TATION	
	ALTERNATIVELY ALONG RAJMAH ROUTE THREE (IAL ROAD, DHARWAR ROAD, THENO	CE VIA OUTWARDS ROUTE	TO TE	ERMINAL POINT AT CROSSMOOR STATION, UNIT 9, CHATSWOF	RTH.
		TATION, CHATSWORTH TO RAJMAH	IAL HOTEL MEREBANK.			
	INTO ROADS 60 HIGHWAY INTO BACK AT ROAD TO BAYVIEW ST INTO IMPALA DF ROAD, MEREBA	1, 336 (R.K. KHANS HOSPITAL), CHA ROAD 1020, ALONG ROAD 1020 INT 1012, THEN INTO ROAD 1009, ALON ATION, ALONG ROAD 301 INTO ROA RIVE, THEN INTO MERANTI STREET, NK STATION.	TSGLEN STATION, ALONG O ROAD 1009, ALONG ROA G ROAD 1009 INTO ROAD AD 302, INTO ROAD 201, AL	ROAD AD 1009 1020, A ONG R	ISON HIGHWAY INTO ROADS 601, 901, 751, 701, 601, 502, 501, T 0 336 INTO ROAD 301, WESTCLIFF STATION, ACROSS HIGGINS 9 (CHILDRENS CLINIC AND CITY TREAUSURER'S OFFICE), THE ALONG ROAD 1020, ACROSS HIGGINSON HIGHWAY INTO ROAD ROAD 201 INTO ROADS 257, ROAD 101 TO HAVENSIDE STATION INTO HIGGINSON HIGHWAY, GRIMSBY ROAD, SOUTH COAST	ON N 0 301,
	NEAR RAJMAHA	AD, PENDLEBURY ROAD, OVER THE	BRIDGE INTO HIMALAYA	ROAD, I	INTO DHARWAR ROAD, RAJMAHAL ROAD TO TERMINAL POINT	Г
	MOBENI HEIGHT MOBENI HEIGHT UNIT 1 TERMINU UNIT 1 TERMINU	TS MEREBANK STATION TS HAVENSIDE STATION JS HAVENSIDE STATION JS BAYVIEW STATION				
	UNIT 3 A TERMIN	JS WESTCLIFFE STATION NUS WESTCLIFFE STATION NUS BAYVIEW STATION				
	UNIT 3 B TERMIN UNIT 3 B TERMIN UNIT 5 A TERMIN UNIT 5 A TERMIN	NUS CHATSGLEN STATION NUS WESTCLIFFE STATION				
	UNIT 5 B TERMIN UNIT 5 B TERMIN	NUS CHATSGLEN STATION NUS CROSSMOOR STATION IINUS CROSSMOOR STATION				
			CE VIA OUTWARDS ROUTE	TO TE	ERMINAL POINT AT CROSSMOOR STATION, UNIT 9, CHATSWOP	RTH.

transport GAZETTE Department: LGKZNG38-2022-DEC Transport **REGION: ALL** Province of KwaZulu-Natal ROUTE THREE (B) CHATSWORTH, UNIT 11 TO JACOBS AND CLAIRWOOD INDUSTRIAL AREAS: OUTWARDS: FROM ROAD 1150, UNNAMED ROAD INTO ROADS, 1101, 1124, 935, 917, 601, 901, 751, 701, 601, INTO HIGGINSON HIGHWAY, GRIMSBY ROAD, SOUTH COAST BOAD ALTERNATIVELY LEICESTER ROAD, OVER THE BRIDGE INTO HIMALAYA ROAD, LANSDOWNE ROAD, LERWICK ROAD, CHAMBERLAIN ROAD, MILNE STREET, BALFOUR ROAD, JACOBS ROAD, DAYAL ROAD, SIRDAR ROAD, SOUTH COAST ROAD, GRIMSBY ROAD, HIGGINSON HIGHWAY TO TERMINAL POINT INWARDS ALONG SOUTH COAST ROAD, GRIMSBY ROAD, HIGGINSON HIGHWAY, THENCE VIA OUTWARDS TO TERMINAL POINT AT ROAD 1150, UNIT 11. ROUTE FOUR UNIT 11 TO AMALGAMATED PACKAGING INDUSTRIES LIMITED OUTWARDS ALONG UNNAMED TO ROADS 1101, 1124, 935, 917, 601, 901, 751, 701, 601, 502, 501, 336, 301, HIGGINSON HIGHWAY, GRIMSBY ROAD, LEICESTER ROAD, KYDOWN ROAD, SOUTH COAST ROAD, AMALGAMATED PACKAGING INDUSTRIES LTD. INWARDS SOUTH COAST ROAD, GRIMSBY ROAD, HIGGINSON HIGHWAY TO TERMINUS POINT. UNIT 9 TO S.A CLOTHING, SHOE CORPORATION, MAN ABOUT TOWN AND BEACON SWEETS OUTWARDS UNIT 9, ROUTE 917 TO S.A. CLOTHING, SHOE CORPORATION, MAN ABOUT TOWN AND BEACON SWEETS, DIRECT VIA ROADS 601, 901, 751, 701, 601, HIGGINSON HIGHWAY, GRIMBY ROAD, SOUTH COAST ROAD AND RETURN. ROUTE SIX UNIT 9, CHATSWORTH TO JACOBS AND CLAIRWOOD INDUSTRIAL AREA INNER: CHATSWORTH UNIT 9, 917 OUTER: JACOBS AND CLAIRWOOD INDUSTRIAL AREAS OUTWARDS COMMENCING AT ROAD 917, UNIT 9 CHATSWORTH ALONG ROAD 917, ACROSS HIGGINSON HIGHWAY INTO ROADS 601, 901, 751, 71, 601, THEN INTO HIGGINSON HIGHWAY ALONG HIGGINSON HIGHWAY, GRIMSBY ROAD, SOUTH COAST ROAD ALTERNATIVELY LEICESTER ROAD, PENDLEBURY ROAD THEN OVER THE BRIDGE INTI HIMALAYA ROAD, LANSDOWNE ROAD, LERWICK ROAD, CHAMBERLAIN ROAD, JACOBS ROAD, DAYAL ROAD, SIRDAR ROAD TO ITS JUNCTION EITH GRIMSBY ROAD, MOBENI INWARDS ALONG SOUTH COAST ROAD, GRIMSBY ROAD, HIGGINSON HIGHWAY, THENCE VIA OUTWARDS ROUTE TO TERMINAL POINT AT ROAD 917, UNIT 9 CHATSWORTH. ROUTE SEVEN UNIT 7 CHATSWORTH TO JACOBS AND CLAIRWOOD INDUSTRIAL AREA OUTWARDS ALONG ROAD 701 TO IT'S JUNCTION WITH THE SLIPWAY, ALONG THE SLIPWAY TO IT'S JUNCTION WITH HIGGINSON HIGHWAY. TO ITS JUNCTION ROUTE EIGHT (A) CROSSMOOR STATION, UNIT 11 CHATSWORTH TO PINETOWN, NEW GERMANY INDUSTRIAL AREA AND PINETOWN HILL STREET BUS RANK. OUTWARDS OU I WARDS FROM UNIT 11, CROSSMOOR RAILWAY STATION ALONG ROADS 1121, 935, 1101, 1117, 1118, HIMALAYA ROAD DRIVE, KLAARWATER ROAD, ROAD 1101, UNNAMED ROAD, HIGGINSON HIGHWAY, MARIANHILL ROAD, RICHMOND ROAD, GILLITS ROAD, REGINA ROAD, RICHMOND ROAD, OLD MAIN ROAD, ALTERNATIVELY CROMPTON STREET, SHEPSTONE ROAD, BLAZE ROAD, RICHMOND AVENUE, PINESIDE ROAD, ESCOMBE ROAD, OLD MAIN ROAD, RICHMOND ROAD, MARINHILL ROAD TO TERMINAL POINT AT CROSSMOOR STATION, UNIT 11 CHATSWORTH FROM NEW GERMANY TO CHATSWORTH OR FROM PINETOWN HILL STREET BUS RANK TO UNIT 11. CROSSMOOR, CHATSWORTH. BOUTE FIGHT (B) R.K. KHANS HOSPITAL AND UNIT 11 TO PINETOWN INDUSTRIAL AREAS, NEW GERMANY OUTWARDS CROSSMOOR STATION, UNIT 11 CHATSWORTH AND PINETOWN, NEW GERMANY INDUSTRIAL AREAS AND PINETOWN VIA OUTWARDS UNIT 11, CROSSMOOR RAILWAY STATION ALONG ROADS 1124, 935, 1101, 1117, 1118, KLAARWATER ROAD, 1101, UNNAMED ROAD, HIGGINSON HIGHWAY, MARIANHILL ROAD, RICHMOND AVENUE, GILLITTS ROAD, REGINA ROAD, RICHMOND ROAD, OLD MAIN ROAD. AI TERNATIVELY OLD MAIN ROAD, RICHMOND ROAD, GILLITTS ROAD ALTERNATIVELY CROMPTON STREET, SHEPSTONE ROAD, BLAZE ROAD, RICHMOND AVENUE, PINESIDE ROAD, ESCOMBE ROAD, OLD MAIN ROAD, MARIANHILL ROAD TO TERMINAL POINT AT CROSSMOOR STATION, UNIT 11, CHATSWORTH. INWARDS NEW GERMANY TO CHATSWORTH OR PINETOWN TO CHATSWORTH WITH EXTENSIONS OF BOUTE FROM CROSSMOOR BAILWAY STATION, ALONG ROADS 917, 601, 901, 751, 701, 601, 917, R.K.KHAN HOSPITAL AND RETURN ALONG THE SAME ROUTE. SUBJECT TO RESTRICTION THAT ON THE FORWARD JOURNEYS TO PINETOWN NO PASSENGERS TO BE PICKED UP BETWEEN SHALLCROSS GARAGE AND PINETOWN AND ON THE RETURN JOURNEYS NO PASSENGERS BE SET DOWN BETWEEN THE ABOVE-MENTIONED POINTS. M C MOODLEY'S STORE, SHALLCROSS TO JACOBS INDUSTRIAL AREAS: OUTWARDS NEAR M C MOODLEY'S STORE, SHALLCROSS ALONG UNNAMED ROAD INTO ROADS 934, 917, 901, 751, 701, 601, 501, HEADLANDS AVENUE, SILVERGLEN DRIVE, TEMPLE DRIVE, ROAD 302, UNDER THE BRIDGE INTO ROAD 1021, ERICA ROAD, FINCH STREET, SYRINGA AVENUE, 52ND, COLLIER AVENUE, CHATSWORTH MAIN ROAD TO IT'S JUNCTION WITH HIGGINSON HIGHWAY, OVER THE BRIDGE INTO ROADS 201, 257, ROAD 101, IMPALA DRIVE, MERANTI STREET, MOBENI HEIGHTS DRIVE, HIGGINSON HIGHWAY, LEICESTER ROAD, GRIMSBY ROAD, SOUTH COAST ROAD, OVER THE BRIDGE NEAR MEREBANK RAILWAY STATION INTO HIMALAYA, LANSDOWNE ROAD, LERWICK ROAD, CHAMBERLAIN ROAD, JACOBS ROAD, DAYAL ROAD, SIRDAR ROAD, SOUTH COAST ROAD INTO GRIMSBY ROAD, LEICESTER ROAD, INTO HIGGINSON HIGHWAY AND RETURN TO TERMINAL POINT AT M C MOODLEYS GTORE, SHOL COOST, AL ONC DRESCRIPED POLITE AT M C MOODLEYS STORE, SHALLCROSS, ALONG PRESCRIBED ROUTE. ROUTE NINE (B) DEMAT SHALLCROSS TO JACOBS AND CLAIRWOOD INDUSTRIAL AREA: COMMENCING DEMAT, OLD SHALLCROSS SCHOOL, HIGGINSON HGHWAY, UNNAMED, KLAARWATER ROAD, M C MOODLEY'S STORE, SHALLCROSS, 1101, 1124, 936, 917, 601, 901, 751, 701, 601, HIGGINSON HIGHWAY, GRIMSBY ROAD, SOUTH COAST ROAD.

LEICESTER ROAD, PENDLEBURY ROAD, HIMALAYA ROAD, LANSDOWNE ROAD, LERWICK ROAD, CHAMBERLAIN ROAD, DOVES, COLLINGWOOD, SOUTH COAST ROAD,

transport GAZETTE Department: LGKZNG38-2022-DEC Transport **REGION: ALL** Province of KwaZulu-Natal ALTERNATIVELY CHAMBERLAIN ROAD, MILNER STREET, BALFOUR ROAD, JACOBS, DAYAL ROAD, SIRDAR ROAD, SOUTH COAST ROAD, TO TERMINAL AT DEMAT, ROUTE TEN HOUTE TEN CHATSWORTH UNIT 7 TO PINETOWN AND NEW GERMANY INDUSTRIAL AREA ALONG ROADS 701, 751, 901, OR 918, 601, 917, 934, 1124, 901, GRANADA STREET, UNNAMED ROAD, HIGGINSON HIGHWAY, MARIANHILL ROAD, RICHMOND ROAD, GILLITTS ROAD, REGINA ROAD, RICHMOND ROAD, OLD MAIN ROAD. ALTERNATIVELY HILL STREET BUS RANK, OLD MAIN ROAD, RICHMOND, GILLITTS ROAD ALTERNATIVELY CROMPTON STREET, SHEPSTONE ROAD, BLAZE ROAD, RICHMOND AVENUE, PINESIDE ROAD, ESCOMBE ROAD, OLD MAIN ROAD, RICHMOND ROAD, MARIANHILL ROAD TO TERMINAL POINTS AT UNIT7, ROAD 701, CHATSWORTH. SUBJECT TO THE RESTRICTION THAT ON FORWARD JOURNEYS TO PINETOWN NO PASSENGERS BE PICKED UP OR SET DOWN BETWEEN SHALLCROSS GARAGE AND PINETOWN AND ON THE RETURN JOURNEY NO PASSENGERS BE SET DOWN BETWEEN THE ABOVE-MENTIONED POINTS. ROUTE ELEVEN UNIT 10, CHATSWORTH TO SUDAR SHIRT MANUFACTURERS EMPLOYEES FROM SUDAR SHIRT MANUFACTURERS INNER: FROM THE CORNER OF ROADS 1012 AND 1009 OUTER: SUDAR SHIRT MANUFACTURERS, MOBENI OUTWARDS FROM THE CORNER OF ROADS 1012 AND 1009, ALONG ROADS 1009, 1020, 301, 257, 101, IMPALA DRIVE, MERANTI STREET, MOBENI HEIGHTS DRIVE, HIGGINSON HIGHWAY, GRIMSBY ROAD, LEICESTER ROAD, KENYON HOWDEN ROAD, SOUTH COAST ROAD TO SUDAR SHIRT MANUFACTURERS, MOBENI. SUDAR SHIRT MANUFACTURERS, MOBENI, SOUTH COAST ROAD, KENYON HOWDEN TO TERMINAL POINT AT UNIT 10, CHATSWORTH, ROUTE TWELVE M C MOODLEY'S STORES, SHALLCROSS TO SUDAR SHIRT MANUFACTURERS: EMPLOYEES FROM SUDER SHIRT MANUFACTURERS. OUTWARDS M C MOODLEY'S STORE, SHALLCROSS, UNNAMED INTO ROADS 934, 917, ACROSS HIGGINSON HIGHWAY TO ROADS 601, 901, 751, 701, 601, 502, 501,336, SLIPWAY, HIGGINSON HIGHWAY, GRIMSBY ROAD, SOUTH COAST ROAD TO SUDAR SHIRT MANUFACTURERS, MOBENI. INWARDS SUDAR SHIRT MANUFACTURERS, MOBENI, SOUTH COAST ROAD, GRIMSBY ROAD, TO TERMINAL POINT AT M C MOODLEY'S STORE, SHALLCROSS. ROUTE THIRTEEN UNIT 10, CHATSWORTH TO JACOBS AND CLAIRWOOD INDUSTRIAL AREA: OUTER: CHATSWORTH UNIT 10 OUTWARDS FROM CORNER ROAD 1021, ALONG ROAD 1021, INTO ROAD 1020, THEN INTO ROAD 1009, INTO 54TH AVENUE, INTO COLLIER AVENUE, INTO CHATSWORTH OLD MAIN ROAD, INTO SLIPWAY, INTO HIGGINSON HIGHWAY TO GRIMSBY ROAD. ALTERNATIVELY LEICESTER ROAD, OVER THE BRIDGE INTO HIMALAYA ROAD, THEN INTO LANSDOWNE ROAD, LERWICK ROAD, CHAMBERLAIN ROAD, MILNER STREET, BALFOUR ROAD, JACOBS, DAYAL ROAD, SIRDAR ROAD, SOUTH COAST ROAD, GRIMSBY ROAD, HIGGINSON HIGHWAY TO TERMINAL POINTS. INWARDS ALONG SOUTH COAST ROAD, GRIMSBY ROAD, HIGGINSON HIGHWAY, THENCE VIA OUTWARDS TO TERMINAL POINT AT ROAD 1021 AND ROAD 301 CORNER, CHATSWORTH ROUTE FOURTEEN UNIT 9 CHATSWORTH TO NATAL UNDERWEAR, JACOBS EMPLOYEES FROM NATAL UNDERWEAR INWARDS FROM CROSSMOOR STATION, ROAD 917, TO HIGGINSON HIGHWAY, ACROSS HIGGINSON HIGHWAY TO 601, THEN ALONG ROAD 601, TO ROAD 901, ALONG ROAD 901 TO ROAD 751, ALONG ROAD 751 TO ROAD 701, ALONG ROAD 701 TO ROAD 601, TO ROAD 502, ALONG ROAD 502, INTO ROAD 601, ALONG ROAD 601 TO ROAD 336, ALONG ROAD 336 TO SLIPWAY TO HIGGINSON HIGHWAY, GRIMSBY ROAD, SOUTH COAST ROAD AI TERNATIVELY LEICESTER ROAD, HIMALAYA ROAD, LERWICK ROAD, CHAMBERLAIN ROAD, HIME STREET, LAWLEY STREET TO NATAL UNDERWEAR. OUTWARDS NATAL UNDERWEAR, LAWLEY STREET, HIME STREET, CHAMBERLAIN ROAD TO TEMINUS AT ROAD 917 CROSSMOOR STATION. NOTE FIFTEEN UNIT 3 CHATSWORTH TO NATAL UNDERWEAR, JACOBS EMPLOYEES FROM NATAL UNDERWEAR. INWARDS INWARDS FROM ROAD 301 AND ROAD 1021 CORNER, ALONG ROAD 301 TO ROAD 302, INTO ROAD 201, INTO ROAD 101, ALONG ROAD 101 TO HIGGINSON HIGHWAY, GRIMSBY ROAD, SOUTH COAST ROAD ALTERNATIVELY LEICESTER ROAD, HIMALAYA ROAD, LERWICK ROAD, CHAMBERLAIN ROAD, HIME STREET, LAWLEY STREET, NATAL UNDERWEAR, JACOBS. OUTWARDS NATAL UNDERWEAR, LAWLEY STREET, HIME STREET, CHAMBERLAIN ROAD TO TERMINAL POINT AT ROADS 301 AND ROAD 1021. ROUTE SIXTEEN (A) SHALLCROSS TO FOYAL PLASTICS AND POLLY WORKS GOPAGS STORE, SHALLCROSS KLAARWATER ROAD, GRANADA STREET, TURN INTO ROADS 1101, 917 ALTERNATIVELY ROADS 1124, 936, 917, TO ROADS 601, 901, 751, 701, 601, 502, 601, 336, SLIPWAY, HIGGINSON HIGHWAY, GRIMSBY ROAD, SOUTH COAST ROAD, ALTERNATIVEL LEICESTER ROAD, PENDLEBURY ROAD, HIMALAYA ROAD, LANSDOWNE ROAD, LERWICK ROAD, CHAMBERLAIN ROAD, MILNER STREET, BALFOUR ROAD, TO JACOBS ROAD, TEAKWOOD ROAD, ROYAL PLASTICS AND POLLY WORKS. LTERNATIVEL ALTERNATIVELY TEAKWOOD ROAD, JACOBS ROAD, BALFOUR ROAD, MILNER STREET, SOUTH COAST ROAD, GRIMSBY ROAD TO TERMINAL POINT AT GOPAGS STORE, SHALLCROSS. SUBJECT TO RESTRICIONS THAT NO INTERMEDIATE PASSENGERS TO BE PICKED UP OR SET DOWN ON THE EAST OF SOUTH COAST ROAD, WHEN ON FORWARD AND RETURN JOURNEYS TO ROYAL PLASTIC AND POLLY WORKS. ROUTE SIXTEEN (B) UNIT 10 CHATSWORTH TO ROYAL PLASTICS AND POLLY WORKS FROM ROADS 1009 AND 1012 CORNER, ALONG ROAD 1009 TO ROADS 1021, 1020, 301, 302, 201, 257, 101, HIGGINSON HIGHWAY, GRIMSBY ROAD, SOUTH COAST ROAD ALTERNATIVELY LEICESTER ROAD, PENDLEBURY ROAD, HIMALAYA ROAD, LANSDOWNE ROAD, LERWICK ROAD, CHAMBERLAIN ROAD, MILNER STREET, BALFOUR

transport GAZETTE Department: LGKZNG38-2022-DEC Transport **REGION: ALL** Province of KwaZulu-Natal ROAD, JACOBS ROAD, TEAKWOOD ROAD, ROYAL PLASTICS AND POLLY WORKS. AI TERNATIVELY TEAKWOOD ROAD, JACOBS, BALFOUR ROAD, MILNER STREET, SOUTH COAST ROAD, GRIMSBY ROAD TO TERMINAL POINT AT UNIT 10 CHATSWORTH. SUBJECT TO THE RESTRICTION THAT NO INTERMEDIATE PASSENGERS TO BE PICKED UP OR SET DOWN ON THE EAST OF SOUTH COAST ROAD WHEN ON THE FORWARD AND RETURN JOURNEYS TO ROYAL PLASTICS AND POLLY WORKS ROUTE SEVENTEEN (A) SHALLCROSS UNITS 11, 10, 9, 7, 6, 5 TO VIKINGS CLOTHING MANUFACTURERS GUTWARDS GOPAGS STORE, SHALLCROSS, HIMALAYA ROAD DRIVE, KLAARWATER ROAD, GRANADA STREET, TURN INTO ROADS 1101, 917 ALTERNATIVELY ROADS 1124, 936, 917 TO ROADS 601, 901, 751, 701, 601, 502, 501, 336, SLIPWAY, HIGGINSON HIGHWAY, GRIMSBY ROAD, SOUTH COAST ROAD, TURN INTO SIRDAR ROAD, THEN INTO ARCHARY ROAD TO VIKING CLOTHING MANUFACTURERS. SUBJECT TO THE RESTRICTION THAT NO INTERMEDIATE PASSENGERS TO BE PICKED UP OR SET DOWN ON THE EAST OF SOUTH COAST ROAD WHEN ON THE FORWARD AND RETURN JOURNEY TO AND FROM VIKING CLOTHING MANUFACTURERS. ROUTE SEVENTEEN (B) CHATSWORTH UNIT 1, 2,3,10 TO VIKING CLOTHING MANUFACTURERS FROM ROADS 1009 AND 1012 CORNER ALONG ROAD 1009 TO ROADS 1021, 1020, 301, 302, 201, 257, 101, HIGGINSON HIGHWAY, GRIMSBY ROAD, SOUTH COAST ROAD, THEN INTO SIRDAR ROAD, INTO ARCHARY TO VIKING CLOTHING MANUFACTURERS. SUBJECT TO RESTRICTION TO RESTRICTION THAT NO INTERMEDIATE PASSENGERS TO BE PICKED UP OR SET DOWN ON THE EAST OF SOUTH COAST ROAD WHEN ON THE FORWARD AND RETURN JOURNEYS TO AND FROM VIKING CLOTHING MANUFACTURERS. ROUTE EIGHTEEN (A) SHALLCROSS TO STUDENT PRINCE MANUFACTURERS, JACOBS OUTWARDS GOPAG'S STORE, SHALLCROSS GOPAG'S STORE, SHALLCROSS, KLAARWATER ROAD, GRANADA STREET, TURN INTO ROADS 1101, 917. ALTERNATIVELY ROADS 1124, 936, 917 TO ROADS 601, 901, 751, 701, 601, 502, 501, 336, SLIPWAY HIIGINSON HIGHWAY, GRIMSBY ROAD, SOUTH COAST ROAD. ALTERNATIVELY LEICESTER ROAD, PENDLEBURY ROAD, HIMALAYA ROAD, LANSDOWNE ROAD TO STUDENT PRNCE MANUFACTURERS SUBJECT TO RESTRICTION THAT NO INTERMEDIATE PASSENGERS TO BE PICKED UP OR SET DOWN ON THE EAST OF SOUTH COAST ROAD WHEN ON THE FORWARD AND RETURN JOURNEYS TO AND FROM STUDENT PRINCE MANUFACTURERS. ROUTE EIGHTEEN (B) UNIT 10, CHATSWORTH TO STUDENT PRINCE MANUFACTURES OUTWARDS FROM ROADS 1009, AND 1012 CORNER ALONG ROAD 1009 TO ROADS 1021, 1020 301, 302, 201, 257, 101, HIGGINSON HIGHWAY, GRIMSBY ROAD, SOUTH COAST ROAD. ALTERNATIVELY ALTERNATIVELY LEICESTER ROAD, PENDLEBURY ROAD, HIMALAYA ROAD, LANSDOWNE ROAD TO STUDENT PRINCE MANUFACTURERS. SUBJECT TO RESTRICTION THAT NO INTERMEDIATE PASSENGERS TO BE PICKED UP OR SET DOWN ON THE EAST OF SOUTH COAST ROAD WHEN ON THE FORWARD AND RETURN JOURNEYS TO AND FROM STUDENT PRINCE MANUFACTURERS. ROUTE NINETEEN CHATSWORTH TO SOUTH CENTRAL MANUFACTURERS, CLAIRWOOD OUTWARDS ROM THE INTERSECTIONS OF GRANADA STREET AND ROAD 1101 TO ROAD 936 ALTERNATIVELY ACTERINATIVELY ROADS 1124, 936, 917, ALONG ROAD 917, ACROSS HIGGINSON HIGHWAY INTO ROADS 601, 901, 751, 701, 601, 502, 501, THEN INTO ROADS 601, 936, (R.K. KHAN HOSPITAL), CHATSGLEN STATION, ALONG ROAD 336, INTO ROAD 301, WESTCLIFFE STATION, ACROSS HIGGINSON HIGHWAY INTO ROAD 1020, INTO ROAD 1009, ALONG 1009 THEN TURN BACK INTO ROAD 12, THEN INTO ROAD 1009, ALONG ROAD 1009, INTO ROAD 1020, ALONG ROAD 1020, ACROSS HIGGINSON HIGHWAY INTO ROAD 301, ALONG ROAD 301, INTO ROAD 302, ALONG ROAD 302, INTO ROAD 201, INTO ROAD S27, 101, ALONG ROAD 101 INTO HIGGINSON HIGHWAY, GRIMSBY ROAD, SOUTH COAST ROAD TURN RIGHT INTO BLAMEY ROAD, INTO HANSON GROVE TO FACTORY, SOUTH CENTRAL MANUFACTURERS, CLAIRWOOD. INWARDS FROM THE FACTORY, BLAMEY ROAD, HANSON DRIVE, SOUTH COAST ROAD VIA ABOVE ROUTE TO CHATSWORTH. ROUTE TWENTY CROSSMOOR STATION, CHATSWORTH TO DEMAT OUTWARDS FROM CROSSMOOR STATION, CHATSWORTH TO DEMAT AND RETURN VIA ROADS 917, 934, 1101, 1117, 1118, GOPAG'S STORE. ALTERNATIVELY ALTERINATIVELY ROADS 917, 936, 924, 1101, GRANADA STREET, KLAARWATER ROAD, HIMALAYA ROAD, GOPAG'S STORE, TURN AROUND INTO HIMALAYA ROAD, KLAARWATER ROAD, GRANADA STREET, UNNAMED ROAD, HIGGINSON HIGHWAY TO DEMAT. ROUTE TWENTY-ONE CHATSWORTH (INTERSECTION OF ROAD 751 AND ROAD 901) TO UNIT 6 CHILDREN AND MENTAL CLINIC FROM THE INTERSECTION OF ROADS 751 AND 901, ALONG ROAD 901 TO ROAD 602, TO ROAD 336, FROM THE INTERSECTION OF ROADS 917 AND 934 TO DEMAT VIA ROADS 936, 1101, 1117, 1118, GOPAG'S, HIMALAYA DRIVE, KLAARWATER ROAD, GRANADA STREET, HIGGINSON HIGHWAY, UNNAMED ROAD, TO DEMAT. ROUTE TWENTY-TWO UNIT 10, CHATSWORTH TO BRIVIK BROS, PINETOWN OUTWARDS FROM 1021 VIA HIGGINSON HIGHWAY, INTO ROADS 201, 302, 301, 336, 601, 701, 751, 901, 601, 917, 934, 1101, 1117, 1118, HIMALAYA DRIVE, GRANADA STREET, HIGGINSON HIGHWAY, MARIANHILL ROAD TO FACTORY AT BRIVIK BROS. PINETOWN. INWARDS INWARDS BRIVIK BROS, PINETOWN TO CHATSWORTH ALONG THE SAME ROUTE. ROUTE TWENTY-THREE SHALLCROSS TO PLAYTEX AFRICA (PTY) LTD EMPLOYEES OF PLAYTEX ONLY INWARDS GOPAG'S STORE, SHALLCROSS, HIMALAYA DRIVE, KLAARWATER ROAD, GRANADA STREET, ROADS 1101, 1124, 936, 917. GUPAG'S STORE, SHALLCHOSS, HIMALAYA DHIYE, KLAARWATER HOAD, GHANADA'S THEET, HOADS 1101, 1124, 936, 917. ALTERNATIVELY ROADS 1101, 934, 917, 601, 901, 751, 701, 601, 502, 501, 601, 336, 301, 302, 201, 257, 101, TO HIGGINSON HIGHWAY, GRIMSBY ROAD, LEICESTER ROAD, PENDLEBURY ROAD, HIMALAYA ROAD, LANSDOWNE ROAD, LERWICK ROAD, CHAMBERLAIN ROAD, BLUFF ROAD, BRIGHTON OR BRUNNING PLACE (PLAYTEX FACTORY), HUTCHINSON STREET, BLUFF, SOUTH COAST ROAD, GRIMSBT ROAD TO TERMINAL. OUTWARDS





Department: Transport Province of KwaZulu-Natal

GAZETTE LGKZNG38-2022-DEC

REGION: ALL

ROAD, INTO SHALLCROSS ROAD, INTO HIMALAYA DRIVE, INTO GRANADA STREET, INTO ROADS 1101, 1124, 935 AI TERNATIVELY

ROADS 1101, 1124, 934, 917, CROSSMOOR STATION, UNIT 9, CHATSWORTH ALONG ROAD 917, ACROSS HIGGINSON HIGHWAY, INTO ROADS 601, 901, 751, 701, 601, 502, 501, THEN INTO ROADS 601, 336, R.K. KHAN HOSPITAL, CHATSGLEN STATION, INTO ROAD 336, ALONG ROAD 336, INTO C2, C3, C4. ALTERNATIVELY

ROAD C4, ALONG ROAD C4, INTO ROAD C7 ALTERNATIVELY AL LEHNA ITVELY ROAD C4, INTO ROAD C5, INTO ROAD C7, ALONG ROAD C7, INTO ROAD 336, THEN INTO ROAD 301, WESTCLIFFE STATION, ACROSS HIGGINSON HIGHWAY INTO ROAD 1020, ALONG ROAD 1020, INTO ROAD 1009, ALONG ROAD 1009 (CHILDRENS CLINIC AND CITY TREAUSURER'S OFFICE), THEN TURN BACK AT ROAD 1012, THEN INTO 1009, INTO ROAD 1020, ACROSS HIGGINSON HIGHWAY INTO ROAD 301, TO BAYVIEW STATION, ALONG ROAD 301 INTO ROAD 302, INTO ROAD 201, INTO ROAD 57, 1010 ALONG ROAD 101 TO HAVENSIDE STATION, INTO IMPALA DRIVE, THEN INTO MERANTI STREET, MOBENI HEIGHTS DRIVE, THEN INTO HIGGINSON HIGHWAY, GRIMSBY ROAD, SOUTH COAST ROAD, MEREBANK RAILWAY STATION.

ALTERNATIVELY LEICESTER BOAD, PENDLEBURY BOAD, OVER THE BRIDGE INTO HIMALAYA BOAD, INTO DHARWAR BOAD, BIKANER BOAD, BADULLA BOAD,

ALTERNATIVELY MONDI, RAJMAHAL ROAD TO TERMINAL POINT NEAR RAJMAHAL HOTEL

FROM VARIOUS BUS TERMINAL TO THEIR RESPECTIVE STATIONS AND RETURN AS AND WHEN REQUIRED IN CONJUNCTION WITH RAIL SERVICE. INWARDS

LONG RAJMAHAL ROAD, THEN VIA OUTWARDS ROUTE TO TERMINAL POINT INTO BURLINGTON DRIVE AT HENLY AND MIDMAR ROADS ALONG RAJMARAL ROAD, THEN VIA OUTWARDS HOUTE TO TERMINAL POINT INTO BURLINGTON DRIVE AT HENLY AND MIDMAR HOADS. RAJMARAL HOTEL TO MEREBANK STATION, UNIT 3B TERMINUS TO CHATSGLEN STATION, MOBENI HEIGHTS TO MEREBANK STATION, UNIT 10 TO WESTCLIFFE STATION, MOBENI HEIGHTS TO HAVENSIDE STATION, UNIT 5A TERMINUS TO CHATSGLEN STATION, UNIT 1 TERMINUS TO HAVENSIDE STATION, UNIT 5A TERMINUS TO CHATSGLEN STATION, UNIT 1 TERMINUS TO BAYVIEW STATION, UNIT 5B TERMINUS TO CHATSGLEN STATION, UNIT 2 TERMINUS TO BAYVIEW STATION, UNIT 5B TERMINUS TO CROSSMOOR STATION, UNIT 2 TERMINUS TO WESTCLIFFE STATION, UNIT 6\79 TERMINUS TO CROSSMOOR STATION, UNIT 3A TERMINUS TO WESTCLIFFE STATION, UNIT 11 TO CROSSMOOR STATION, UNIT 3B TERMINUS TO WESTCLIFFE STATION, SHALLCROSS TERMINUS TO STATION, BURLINGTON HEIGHTS TERMINUS TO CROSSMOOR STATION, UNIT 3B TERMINUS TO WESTCLIFFE ROUTE TWENTY-NINE

PASSENGERS AND THEIR PERSONAL EFFECTS CHATSWORTH UNIT 10 TO DURBAN- WESTVILLE UNIVERSITY

OUTWARDS

FROM ROAD 1021 INTO ROAD 1020, ALONG ROAD 1020 INTO ROADS 301, 302, 201, HIGGINSON HIGHWAY

ALTERNATIVELY

ROADS 2012, 257, 101, HIGGINSON HIGHWAY ALTERNATIVELY ROAD 101, IMPALA DRIVE, INTO HIGGINSON HIGHWAY, INTO N2, ALONG N2 INTO N3 TO JAN SMUTS HIGHWAY TO DURBAN – WESTVILLE UNIVERSITY INWARDS

DURBAN WESTVILLE UNIVERSITY TO ROAD 1021 VIA THE ABOVE ROUTES WITHIN THE RESTRICTION THAT: ON TRIPS TO WESTVILLE UNIVERSITY NO PASSENGERS BE PICKED UP AFTER THE INTERSECTION OF N2 AND HIGGINSON HIGHWAY AND ON TRIPS FROM WESTVILLE UNIVERSITY, NO PASSENGERS BE SET DOWN BEFORE THE INTERSECTION OF N2 AND HIGGINSON HIGHWAY ROUTE THIRTY

PASSENGERS AND THEIR PERSONAL EFFECTS

MONDI PAPER COMPANY MEREBANK TO DURBAN-WESTVILLE UNIVERSITY WITH INTERCHANGEABILITY

MONDI FALEN COMPANY MEREDANK TO DORDAN-WESTVILLE UNIVERSITY WITH INTERCHANGEABILITY OUTWARDS FROM MONDI PAPER MILLS, TRAVENSCORE DRIVE, INTO BADULLA DRIVE, INTO BIKANER, INTO DHARWA ROAD, HIMALAYA ROAD, OVER THE BRIDGE INTO PENDLEBURY ROAD, LEICESTER ROAD ALTERNATIVELY

SOUTH COAST ROAD, GRIMSBY ROAD, HIGGINSON HIGHWAY INTO N2, ALONG N2 INTO SLIPWA, INTO N3, INTO JAN SMUTS HIGHWAY TO DURBAN -WESTVILLE UNIVERSITY

INWARDS IDURBAN WESTVILLE UNIVERSITY TO MONDI PAPER MILLS VIA THE ABOVE ROUTE.

BOUTE THIRTY-ONE

TERMINAL POINTS INNER: VICTORIA STREET BUS RANK, ALTERNATIVELY TERMINAL POINT, SYDNEY ROAD BUS RANK LOADING BAY

OUTER: HIGH TENSION OVERHEAD POWER LINES IN ROAD 301, CHATSWORTH NEAR JUNCTION OF ROADS 301 AND 326.

PASSENGERS AND THEIR PERSONAL EFFECTS

OUTWARDS FROM VICTORIA STREET BUS RANK ALONG VICTORIA STREET TO ITS JUNCTION WITH WARWICK AVENUE, ALONG WARWICK AVENUE TO ITS JUNCTION WITH BEREA ROAD, ALONG BEREA ROAD TO ITS JUNCTION WITH GALE STREET, ALONG GALE STREET TO ITS JUNCTION WITH UMBILO ROAD, ALONG UMBILO ROAD TO ITS JUNCTION WITH SARNIA ROAD, ALONG SARNIA ROAD TO ITS JUNCTION WITH EDWIN SWALES V C DRIVE, ALONG EDWIN SWALES V C DRIVE TO ITS JUNCTION WITH SOUTH COAST ROAD, ALONG SOUTH COAST ROAD TO ITS JUNCTION WITH GRIMSBY ROAD, ALONG GRIMSBY ROAD TO ITS JUNCTION WITH HIGGINSON HIGHWAY, ALONG HIGGINSON HIGHWAY TO ITS JUNCTION WITH ROAD 301, ALONG ROAD 301, TO THE OUTER TERMINAL POINT.

301, TO THE OUTER TERMINAL POINT. ALTERNATIVELY FROM VICTORIA STREET BUS RANK, ALONG VICTORIA STREET TO ITS JUNCTION WITH WARWICK AVENUE, ALONG WARWICK AVENUE TO ITS JUNCTION WITH SMITH STREET, ACROSS SMITH STREET TO ITS JUNCTION WITH SYDNEY ROAD ALONG SYDNEY ROAD, TO ITS JUNCTION WITH CONGELLA ROAD, ALONG CONGELLA ROAD TO ITS JUNCTION WITH UMBILO ROAD, ALONG UMBILO ROAD, THENCE ALONG THE ROUTE HEREIN BEFORE PRESCRIBED TO THE OUTER TERMINAL INWARDS

FROM THE OUTER TERMINAL POINT ALONG ROAD 301 TO ITS JUNCTION WITH HIGGINSON HIGHWAY, ALONG HIGGINSON HIGHWAY TO ITS JUNCTION THE OUTER TERMINAL POINT ALONG HOAD 301 TO ITS JUNCTION WITH HIGGINSON HIGHWAY, ALONG HIGGINSON HIGHWAY TO ITS JUNCTION WITH GRIMSBY ROAD, ALONG GRIMSBY ROAD TO ITS JUNCTION WITH SOUTH COAST ROAD, ALONG SOUTH COAST ROAD TO ITS JUNCTION WITH EDWIN SWALES V C DRIVE, ALONG EDWIN SWALES V C DRIVE TO ITS JUNCTION WITH SOUTH COAST ROAD, ALONG SARNIA ROAD TO ITS JUNCTION WITH UMBILO ROAD, ALONG DITS JUNCTION WITH GALE STREET, ALONG GALE STREET TO ITS JUNCTION WITH BEREA ROAD, ALONG BEREA ROAD TO ITS JUNCTION WITH GALE STREET, ALONG GALE STREET TO ITS JUNCTION WITH BEREA ROAD, ALONG VICTORIA STREET BUS RANK.

ALTERNATIVELY

FROM OUTER TERMINAL POINT CONCERNED ALONG THE ROUTE PRESCRIBED ABOVE TO UMBILO ROAD AT ITS JUNCTION WITH CONGELLA ROAD, ALONG CONGELLA ROAD TO ITS JUNCTION WITH SYDNEY ROAD, ALONG SYDNEY ROAD TO ITS JUNCTION WITH SMITH STREET, ACROSS SMITH STREET TO ITS JUNCTION WITH WARWICK AVENUE, ALONG WAMICK AVENUE TO ITS JUNCTION WITH VICTORIA STREET, ALONG VICTORIA STREET TO THE DATABASE TO A DATA A TO THE VICTORIA STREET BUS RANK. SUBJECT TO RESTRICTION

ISUBJECT TO RESTRICTION THAT ON THE JOURNEYS TO CHATSWORTH NO PASSENGERS BE SET DOWN UNTIL THE JUNCTION OF ROAD 201, CHATSWORTH AND HIGGINSON HIGHWAY IS REACHED AND THAT ON JOURNEYS FROM CHATSWORTH NO PASSENGERS BE PICKED UP AFTER PASSING THIS JUNCTION. THAT THE SERVICES ARE TO BE PER COMMUNAL TIME TABLE; POSITIONS TO BE ROTATED ON A WEEKLY BALLOT, AND BUS RANK AT CHATSWORTH AND VICTORIA STREET BE IN CHARGE OF RANK MANAGERS TO BE APPOINTED ON MUTUAL AGREEMENT BETWEEN BUS OPERATORS CONCERNED, RELATIVE AUTHORITY SUBJECT TO REVIEW BY THIS BOARD AT ANY TIME. ROUTE FORTY-SIX

FROM NEW PROCESS PLANT FOR NATIONAL CO-OPERATIVE DAIRIES LTD, NORTHDENE TO HARDEN AVENUE, SEAVIEW INDUSTRIAL AREA. OUTWARDS

FROM NEW PROCESS PLANT FOR NATIONAL CO-OPERATIVE DAIRIES LTD, AT SCHOOL LANE ACCESS ROAD, INTO OLD RICHMOND ROAD, ALONG OLD RICHMOND ROAD, TURN LEFT INTO MR 455, ALONG MR455 TURN LEFT INTO KLAARWATER ROAD, ALONG KLAARWATER ROAD, TURN RIGHT INTO GRANADA STREET, ALONG GRANADA STREET, TURN LEFT INTO CROSSMOOR DRIVE, ALONG CROSSMOOR DRIVE, TURN RIGHT INTO HIGH



No.		transport Department: Transport Province of KwaZulu-Natal		GAZETTE LGKZNG38-2022-DEC REGION: ALL
1)	Application Nun	nber: APP0145415	2)	Gazette Number: LGKZNG38-2022-DEC
3)	Applicant: D M S ID NO. 1997/042 Association: NC		4)	Applicant Address: P O BOX 78 UMKOMAAS KWAZULU NATAL 4170
5)	Existing Licence ID NO. NOT APP	e Holder: NOT APPLICABLE PLICABLE	6)	Existing Licence Holder Address: NOT APPLICABLE
7)	Type of applicat	ion: NEW OPERATING LICENCE	8)	Operating Licence Number: 1326224
ý 9)	Vehicle Type: B	US	10)	1 X 66 (SEATED) + 10 (STANDING)
11)	Region: ETHEK	WENI AND ILEMBE		
12.1	KZPRERC279178	87 - VARIOUS BUS ROUTES M SINGH'S TOURS		
	2. PERSONS ANI GRAVESEND FA AND ROSENEAT 3. S.A.I.C.C.O.R I MOODIE STREET AND RETURN. 4. PERSONS ANI VIA CRAGIEBUR 5. PERSONS WH SIXTY) KILOMET 6. PERSONS ANI	H. EMPLOYEES AND THEIR PERSONAL EFFECTS FROM UN T, ROBINSON STREET, EMOYENI STREET, AQULERA AV D THEIR PERSONAL EFFECTS FROM FOUNTAIN HEAD (IN, ROSENEATH, HULL VALLEY AND RETURN. IO HAS ORGANISED THEMSELVES INTO A GROUP AND RES FROM UMKOMAAS RAILWAY STATION SUBJECT TO D THEIR PERSONAL EFFECTS:	VAY STATION BEYOND OLD MKOMAZI MA ('ENUE, MC LE TERMINAL P(THEIR PERS(I TO: TERMINUS AND RETURN VIA MC LEAN/ PATTERSON STREETS NSION VIA BRAD STREET, BISSET STREET, REYNOLD STREET, EAN STREET TO S.A.I.C.C.O.R FACTORY VIA SHEPSTONE STREET DINT FOUNTAIN HEAD STORE) TO UMKOMAAS RAILWAY STATION DNAL EFFECTS. WITHIN A RADIUS OF 160 (ONE HUNDRED AND
	 7. VIMBENDHLEI 8. PERSONS ANI STREETS. 9. PERSONS ANI LEAN / PATTERS 10. PERSONS ANI (1) FROM DELOS PATTERSON STI (2) FROM UMBEI (3) CHIEF MANE' AND CF 11. PERSONS AN PATTERSON STI 12. PERSONS AN DELOS ESTATE STREETS. 13. PERSONS AN CROWDERS FAS 	AL //A CROWDERS AND PATTERSON / MCLEAN STREETS. LA TO UMKOMAAS RAILWAY STATION VIA DELOS, HULL D THEIR PERSONAL EFFECTS; FROM UMKOMAAS TO EI O THEIR PERSONAL EFFECTS; FROM AMAHLONGWA RI SON STREETS, UMKOMAAS AND RETURN. (AMAHLONGWA RI D THEIR PERSONAL EFFECTS: S ESTATE TO UMKOMAAS AND RETURN VIA CROWDERS REET. NDHELELA TO UMKOMAAS RAILWAY STATION AND RET YEZE'S KRAAL TO UMKOMAAS AND RETURN VIA DELOS AGIEBURN. ND THEIR PERSONAL EFFECTS: FROM UMKOMAAS RAIL REETS AND NAIDOO'S STORE AMAHLONGWA. ND THEIR PERSONAL EFFECTS: FROM A POINT 1,6 KILC ROAD TO UMKOMAAS RAILWAY STATION AND RETURN ND THEIR PERSONAL EFFECTS: FROM A POINT 1,6 KILC ROAD TO UMKOMAAS RAILWAY STATION AND RETURN ND THEIR PERSONAL EFFECTS: FROM AMAHLONGWA F MONTHEIR PERSONAL EFFECTS: FROM AMAHLONGWA F ND THEIR PERSONAL F	LLINGHAM AI VER BRIDGE WA DIPPING [•] S FARM AND [•] URN. 3, HULL VALL LWAY STATIC DMETRES BE [•] I, VIA HULL V RIVER SOURC N / PATTERS	ND RETURN VIA CROWDERS AND MC LEAN / PATTERSON TO UMKOMAAS RAILWAY STATION VIA OLD MAIN ROAD TO MC TANK). MC LEAN EY, ROSENEATH DN TO ELLINGHAM (BAYAT'S STORE) AND RETURN, VIA MC LEAN / YOND THE JUNCTION OF CROWDER'S FARM ROAD WITH THE ALLEY, ROSENEATH, CRAGIEBURN AND MC LEAN / PATTERSON CE BRIDGE TO UMKOMAAS RAILWAY STATION VIA DELOS ESTATE,
	JUNCTION WITH UMKOMAAS RAI PERSONS AND T		R 78 INTO MC	LEAN STREET, INTO PATTERSON STREET TO TERMINUS AT
	1. FROM DELOS A) SHEZI'S KRAA B) UMKOMAAS V			AGIEBURN AND RETURN.
	FROM UMKOMA PERSONS AND T 1. FROM DELOS 2. FROM VIMBEN	THEIR PERSONAL EFFECTS: AS TO ELLINGHAM AND RETURN VIA CROWDERS AND I THEIR PERSON EFFECTS: ESTATE TO UMKOMAAS AND RETURN VIA CROWDERS VDLELA TO UMKOMAAS RAILWAY STATION AND RETUR 'EZA'S KRAAL TO UMKOMAAS AND RETURN VIA DELOS	FARM AND N	IC LEAN / PATTERSON STREETS.
	FROM UMKOMA. AMAHLONGWA. PERSONS AND T FROM AMAHLON RETURN. (AMAH PERSONS AND T FROM A POINT 1 STATION AND R PERSONS AND T FROM AMAHLON ROSENEATH, CT FROM KWA SHE ROAD TO THE JI TERMINATE AT 1 PERSONS WHO WITHIN A RADIU SUBJECT TO TH	THEIR PERSONAL EFFECTS: NGWA RIVER BRIDGE TO UMKOMAAS RAILWAY STATIO ILONGWA DIPPING TANK) THEIR PERSONAL EFFECTS: 1,6 KILOMETRES BEYEOND THE JUNCTION OF CROWDEF ETURN VIA HULL VALLEY, ROSENEATH, CRAGIEBURN / THEIR EFFECTS: NGWA RIVER SOURCE BRIDGE TO UMKOMAAS RAILWA' RAGIEBURN, MC LEAN / PATTERSON STREETS AND RET ZI STORE TO UMKOMAAS RAILWAY STATION ALONG UI UNCTION WITH ROAD MR 78, TO ROSENEATH, THEN AL UMKOMAAS RAILWAY STATION AND RETURN VICE VER HAVE ORGANISED THEMSELVES INTO A GROUP, AND IS OF 160 (ONE HUNDRED AND SIXTY) KILOMETRES FRI E EXPLICIT CONDITION THAT THE CONVEYANCE OF SU	N VIA OLD M RS FARM RO. AND MC LEAN Y STATION V TURN. NNAMED RO. ONG ROAD N ISA. THEIR PERSS OM UMKOMA JCH A GROUI	IA DELOS ESTATES, CROWDERS FARM, HULL VALLEY, AD TO JUNCTION WITH OLD MAIN ROAD THEN ALONG UNNAMED IR 78 INTO MC LEAN STREET, INTO PATTERSON STREET TO DNAL EFFECTS:

transport GAZETTE Department: LGKZNG38-2022-DEC Transport **REGION: ALL** Province of KwaZulu-Natal MORE OF THE FOLLOWING OCCASIONS: A) A WEDDING B) A FUNERAL C) A RELIGIOUS GATHERING D) A SPORTS MEETING. EITHER AS COMPETITORS OR AS SPECTATORS E) A PICNIC OR ANY OTHER SIMILAR FORM OF ORGANISED AMUSEMENT OR RECREATION ROUTE FROM LOTUS DRIVE PHASE 1 (CRAGIEBURN HOUSING PROJECT) TO UMKOMAAS RAILWAY STATION AND RETURN ROUTE DESCRIPTION: FROM LOTUS DRIVE (PHASE 1 CRAGIEBURN HOUSING PROJECT), ALONG LOTUS DRIVE TO THE END, RETURN ALONG LOTUS DRIVE, LEFT INTO PROTEA DRIVE AND ALONG PROTEA DRIVE BACK INTO LOTUS DRIVE AND TURN RIGHT INTO MR 78 ALONG MR 78, MC LEAN STREET AND PATTERSON STREET TO UMKOMAAS RAILWAY STATION. RETURN TRIP ALONG THE SAME ROUTE. PERSONS AND THEIR PERSONAL EFFECTS FROM: UNKOMAS BUS RANK ALONG PATTERSON STREET, MC LEAN STREET, MR78 THEN TURN RIGHT INTO WATONSIA ROAD (HOUSING PROJECT) ALONG WATSONIA ROAD THEN INTO POINSETTIA DRIVE BACK INTO WATSONIA ROAD AND RETURN ALONG THE SAME ROUTE. PERSONS AND THEIR PERSONAL EFFECTS: ROUTES: 1. FROM JUNCTION OF ROAD 197/3 & ROAD 75/3 TO SCOTTSBURGH COURT HOUSE VIA UMZINTO, PARK RYNIE RAILWAY STATION AND RENISHAW HOSPITAL AND RETURN 2. FROM UMZINTO TO SCOTTBURGH VIA RENISHAW HOSPITAL, PARK RYNIE RAILWAY STATION AND RETURN. 3. FROM UMZINTO AND SCOTTBURGH MAGISTRATES COURT VIA UMZINTO BUS RANK, PARK RYNIE AND RENISHAW HOSPITAL WITH EXTENSION OF ROUTE FROM JUNCTION TO SCOTTBURGH COURT HOUSE. 4. BETWEEN SINGH'S HOUSE AND SCOTTBURGH MAGISTRATES COURT VIA UMZINTO BUS RANK, HAZELWOOD TOWNSHIP, PARK RYNIE AND RENISHAW HOSPITAL AND RETURN. 5. BETWEEN JUNCTION ROAD AND SCOTTBURGH MAGISTRATES COURT VIA SINGH'S HOUSE, MYM TEXTILES, HAZELWOOD TOWNSHIP AND SHOE 5: BETWEEN SUNCTION PARK RYNIE AND RENISHAW HOSPITAL FACTORY, UMZINTO, PARK RYNIE AND RENISHAW HOSPITAL 6: BETWEEN JUNCTION ROAD AND RENISHAW HOSPITAL VIA UMZINTO, PARK RYNIE RAILWAY STATION, GOBRIE'S HOUSE, BALLA'S TEA ROOM, PARK RYNIE CASH STORE AND PARK HILL GARAGE AND SCOTTBURGH. 7: BETWEEN SINGH'S HOUSE (UMZINTO) TO RENISHAW SCHOOL VIA OCEAN VIEW, PARK RYNIE RAILWAY STATION AND LORSEN ESTATES AND SCOTTBURGH COURT HOUSE 8. FROM JUNCTION ROAD TO R.K. KHAN HOSPITAL, DURBAN VIA UMZINTO, HAZELWOOD TOWNSHIP, PARK RYNIE TOWNSHIP AND RENISHAW BARRACKS AND RETURN VIA THE SAME ROUTE. ROUTE SCHEDULE BETWEEN JUNCTION AND SCOTTBURGH MAGISTERIAL COURT VIA UMZINTO BUS RANK AND PARK RYNIE AND RENISHAW HOSPITAL. ROUTE SCHEDULE: BETWEEN ESPERANZA DRIFT STORE AND RENISHAW HOSPITAL VIA UMZINTO AND PARK RYNIE RAILWAY STATION AND SCOTTBURGH. ROUTE SCHEDULE BETWEEN SINGH'S HOUSE. HAZELWOOD, UMZINTO AND SCOTTBURGH AND RETURN VIA PARK RYNIE RAILWAY STATION BOUTE SCHEDULE BETWEEN ESPERANZA DRIFT STORE AND SCOTTBURGH COURT HOUSE VIA UMZINTO, PARK RYNIE AND RENISHAW. ROUTE SCHEDULE PERSONS AND THEIR PERSONAL EFFECT: FROM PORT SHEPSTONE BUS RANK (MAGISTERIAL DISTRICT OF PORT SHEPSTONE) TO SOLDIERS WAY BUS RANK (MAGISTERIAL DISTRICT OF DURBAN) AND RETURN. INWARD INWARD: FROM PORT SHEPSTONE BUS RANK, ALONG REYNOLD STREET, TURN RIGHT INTO COLLEY STREET, ALONG COLLEY STREET INTO BAZELY STREET, ALONG BAZELY STREET, LEFT INTO N2, ALONG N2 VIA, UMZUMBE, HIBBERDENE, UMTWALUME, SEZELA, TURN LEFT ONTO ROAD 197/3 AND PROCEED VIA IFAFA MISSION THEN ONTO MAIN ROAD IN UMZINTO VIA RIVERSIDE PARK TO JUNCTION WITH HAZELWOODD DRIVE, TURN RIGHT INTO HAZELWOODD DRIVE AND PROCEED ALONG HAZELWOOD DRIVE THEN INTO TEXTILE ROAD TO COURT ROAD AND PROCEED LEFT ON COURT ROAD TO ROAD 22/1 AND PROCEED ALONG ROAD 22/1 TO JUNCTION WITH MAIN ROAD 3 (R105) PROCEED LEFT ON MAIN ROAD 3 (R103) TO JUNCTION WITH P188 PROCEED LEFT ON F188 TO GLIDE OFF ONTO N2, PROCEED ONTO N2 THEN GLIDE OFF ONTO ROAD P81 , PROCEED ON ROAD P81 ALONG SOUTH COAST ROAD, UMBILO ROAD, SYDREY ROAD, INTO WARWICK AVENUE, ALICE STREET, SOLDIERS WAY ONTO SOLDIERS WAY BUS RANK. (ALTERNATIVELY - STANGER STREET, ORDNANCE ROAD, SOLDIERS WAY INTO BUS RANK) OUTWARD. SOLDIERS WAY BUS RANK ALONG FIELD STREET ONTO LEOPOLD STREET, WARWICK AVENUE, WILLIAMS ROAD, SYDNEY ROAD ONTO SOUTH COAST ROAD, ROAD P81 ONTO N2 AND ROUTE AS PER INWARD JOURNEY TO PORT SHEPSTONE BUS RANK. SUBJECT TO RESTRICTION: THAT NO PASSENGERS MAY BE PICKED UP OR SET DOWN ON N2 BETWEEN DURBAN AND KELSO AND SUBJECT TO FURTHER RESTRICTION THAT ON FORWARD JOURNEYS TO DURBAN NO PASSENGERS BE PICKED UP ALONG SOUTH COAST ROAD AND ON THE RETURN JOURNEY NO PASSENGERS BE SET DOWN ALONG SOUTH COAST ROAD. SUBJECT TO THE CONDITION: THAT ONLY 2 VEHICLES BE OPERATED AT ANY ONE TIME. BOUTE SCHEDULE BETWEEN ESPERANZA, DRIFT STORE & SCOTTBURGH MAGISTRATES COURT VIA SINGH'S HOUSE, MYM TEXTILES, HAZELWOOD TOWNSHIP AND SHOE FACTORY, BETWEEN UMZINTO, PARK RYNIE AND RENISHAW ROUTE SCHEDULE: BETWEEN SINGH'S HOUSE (UMZINTO) RENISHAW SCHOOL VIA OCEAN VIEW, PARK RYNIE RAILWAY STATION AND LORSEN ESTATE AND SCOTTBURGH COURT HOUSE. ROUTE SCHEDULE: FROM ESPERANZA TO R.K HOSPITAL, DURBAN VIA UMZINTO, HAZELWOOD TOWNSHIP, PARK RYNIE TOWNSHIP AND RENISHAW BARRACKS AND RETURN VIA THE SAME BOUTE. ROUTE SCHEDULE: BETWEEN ESPERANZA DRIFT STORE AND ESPERANZA HOSPITAL VIA UMZINTO, PARK RYNIE RAILWAY STATION, GOBRIE'S HOUSE, BALLA'S TEA ROOM, PARK RYNIE CASH STORE AND PARKHILL GARAGE AND SCOTTBURGH. ROUTE SCHEDULE: BETWEEN ESPERANZA DRIFT STORE AND RENISHAW HOSPITAL VIA UMZINTO, PARK RYNIE RAILWAY STATION AND SCOTTBURGH COURT HOUSE. RETURN JOURNEY: ESPERANZA TO R.K. KHAN HOSPITAL AND VICE VERSA. PERSONS WHO HAVE ORGANISED THEMSELVES INTO A GROUP AND THEIR PERSONAL EFFECTS; FROM UMZINTO POST OFFICE TO POINTS WITHIN A RADIUS OF 80 (EIGHTY) KILOMETRES FROM UMZINTO POST OFFICE. SUBJECT TO THE EXPLICIT CONDITION: THAT THE CONVEYANCE OF SUCH A GROUP OF PERSONS MAY ONLY BE UNDERTAKEN IF THE SAME GROUP OF PERSONS UNDERTAKE THE FORWARD JOURNEY AND THE RETURN JOURNEY AS A PARTY FOR THE EXCLUSIVE PURPOSE TO ATTEND ON OR MORE OF THE FOLLOWING OCCASIONS I) A WEDDING II) A FUNERAL III) A RELIGIOUS GATHERING



Department: Transport Province of KwaZulu-Natal

GAZETTE LGKZNG38-2022-DEC **REGION: ALL**

IV) A SPORT MEETING, EITHER AS COMPETITORS OR AS SPECTATORS; V) A PICNIC OR ANY OTHER SIMILAR FORM OR ORGANISED AMUSEMENT OR RECREATION. PASSENGERS WHO ARE IN POSSESSION OF VALID SPOORNET TICKETS AND PARCELS ON A VEHICLE HIRE BASIS ON BEHALF OF SPOORNET ON ROUTES OR WITHIN AREAS COVERED BY PERMITS ISSUED TO SPOORNET BY LOCAL TRANSPORTATION BOARDS: WITHIN THE PROVINCE OF NATAL. PERSONS AND THEIR PERSONAL EFFECTS:

PERSONS AND THEIR FEROIDAL ETTECTO. ROUTE 1 (A) AND (B) FROM SHIP AHOY TO AMANZIMTOTI DEPOT VIA NATALIA, OCEAN VIEW ROAD, WINKELSPRUIT POST OFFICE, MIDDLETON ROAD, MOOI STREET, ST CLAIR CENTRE, STRALITZIA W.L.B. GUS BROWN ROAD, DOONSIDE SHOPS, ROCK VIEW TEA ROOM DIRECT AND RETURN.

FROM AMANZIMTOTI DEPOT TO BEACH ROAD, ALBATROSS FLATS, KINGSWAY AND RETURN TO AMANZIMTOTI DEPOT FROM AMANZIMTOTI DEPOT TO BEACH ROAD, ALBATROSS FLATS, KINGSWAY AND RETURN TO AMANZIMTOTI DEPOT

ROUTE 3 TEROM AMANZIMTOTI DEPOT TO BERNADOTTE DRIVE, RETIEF ROAD, ATHOL PATON DRIVE, FROST DRIVE, DAN PIENAAR DRIVE, BOWEN DRIVE, UMDONI ROAD, FYNN ROAD, CATO CRESCENT, ARBUTHNOT ROAD, ROSS ROAD, ADAMS ROAD, KINGSWAY AND RETURN TO AMANZIMTOTI. ROUTE 2

ROUTE 2 PERSONS AND THEIR PERSONAL EFFECTS: A) BETWEEN HARCOMBE ROAD TERMINUS, WARNER BEACH AND KINGSWAY, AMANZIMTOTI, VIA HARCOMBE ROAD, RADBOURNE ROAD, ALMOND ROAD, UMDONI GROVE, ST BONIFACE MAZE, WHITFIELD DRIVE, (RIET ROAD TO OUTSPAN CARAVAN PARK AND RETURN VIA) WHITFIELD DRIVE, TIBOCHINA PLACE, STORM LILY ROAD, WINFRED DRIVE, TECOMA ROAD, MAIN ROAD R78, KINGSWAY GUS BROWN ROAD, KINGSWAY, SEADOONE ROAD, GARDINER ROAD, SCHOOL ROAD, KINGSWAY (AMANZIMTOTI). B) CIRCULAR ROUTE FROM KINGSWAY, AMANZIMTOTI VIA, KINGSWAY, SCHOOL ROAD, GARDINER ROAD, SEADOONE ROAD, KINGSWAY, GUS BROWN ROAD, STRELITZIA ROAD, HARCOMBE ROAD, RADBOURNE ROAD, ALMOND ROAD, UMDONI GROVE, ST BONIFACE MAZE, WHITFIELD DRIVE, (RIET ROAD TO OUTSPAN CARAVAN PARK AND RETURN VIA) WHITFIELD DRIVE, TIBOCHINA PLACE, STORM LILY ROAD, WINIFRED DRIVE, TECOMA ROAD, MAIN ROAD R78, KINGSWAY, STRELITZIA ROAD, GUS BROWN ROAD, KINGSWAY, SEADOONE ROAD, GARDINER ROAD, GARDINER ROAD, SCHOOL ROAD AND KINGSWAY KINGSWAY,

PERSON AND THEIR PERSONAL EFFECTS:

1. FROM WINKELSPRUIT P.O ALONG KINGSWAY THEN LEFT ALONG STRALITZIA ROAD THEN ALONG GUS BROWN ROAD UNTIL IT JOINS KINGSWAY ROAD. TURN LEFT IN KINGSWAY AND ALONG KINGSWAY TO TURN OFF FOR DOONSIDE. THEN ALONG THE CONT. OF KINGSWAY PAST THE AMANZINTOTI GOLF COURSE TURN RIGHT IN JOINERY ROAD THEN ALONG JOINERY TO THE PRIVATE ROAD TO THE REFINERIES OF SHELL AND B.P. IN PROSPECTON

IN PROSPECTON. 2. FROM THE REFINERY ALONG JOINERY ROAD THEN ALONG KINGSWAY TOWARDS ATHLONE PARK THEN RIGHT ALONG LINSCOTT ROAD TOWARDS ATHLONE PARK SHOPPING CENTRE ALONG KINGS ROAD FAIRWAY UNTIL IT JOINS KINGSWAY, THEN ALONG KINGSWAY TO UMDONI ROAD, TURN RIGHT IN UMDONI ROAD TO THE KINGSWAY HIGH SCHOOL. FROM THE SCHOOL ALONG UMDONI ROAD THEN LEFT IN ROWEN STREET, ALONG DAN PIENAAR DRIVE TO FROST STREET, THEN LEFT TO KUSWAY SCHOOL. THEN RIGHT ALONG ATHOL PATON DRIVE, LEFT IN RETIEF STREET THEN RIGHT IN BERNADOTTE AND TO AMANZIMTOTI STATION.

AMANZIMTOTI STATION ALONG KINGSWAY TURN RIGHT IN SCHOOL ROAD THEN LEFT IN GARDINER STREET TO WORLDS VIEW. FROM WORLDS VIEW INTO SEADOONE ROAD THEN RIGHT INTO GARDINER STREET IN SCHOOL ROAD THEN LEFT IN REED ROAD ACROSS THE RIVER INTO ISUNDU DRIVE AND BACK TO TOTI STATION. ROUTE A

ROUTE A: FROM SHIPS AHOY, WILLIAMS BROWN ROAD (ILLOVO BEACH), ELIZABETH AVENUE, OCEAN VIEW ROAD, HUNT ROAD, WINKELSPRUIT ROAD, KINGSWAY, MAIN ROAD, (DOONSIDE), KINGSWAY (ATHLONE PARK), PROSPECTON ROAD, R102, LOUIS BOTHA AIRPORT ROAD, RIGHT INTO SOUTHERN FREEWAY M4, VICTORIA EMBANKMENT, FIELD STREET, PINE STREET, GREY STREET, BROAD STREET, SMITH STREET, ALEXANDRA STREET, SOUTHERN FREEWAY, NATIONAL ROAD N2, AMANZINTOTI TURNOFF INTO KINGSWAY AT ADAMS ROAD BRIDGE, STOP OPPOSITE BJORSETH CRESCENT JUNTION WITH KINGSWAY. BOUTE B

ROUTE B: FROM CORNER BJORSETH CRESCENT/KINGSWAY LEFT INTO KINGS ROAD (ATHLONE PARK) WARNER ROAD, ABELIA ROAD, CYPRESS ROAD, KINGSWAY, PROSPECTON ROAD, R102, LOUIS BOTHA AIRPORT ROAD ONTO SOUTHERN FREEWAY M4, ALEXANDRA STREET (DURBAN MUNICIPAL AREA) PARK STREET, WEST STREET, POINT ROAD, BELL STREET, ERSKINE TERRACE, RUTHERFORD STREET, BAY TERRACE, VICTORIA EMBANKMENT, SOUTHERN FREEWAY M4, NATIONAL ROAD, GLIDEOFF INTO DICKENS ROAD, FAIRWAY ROAD, LINSCOTT ROAD, WARNER ROAD (ATHLONE PARK), KINGS ROAD, FAIRWAY ROAD, KINGSWAY, MAIN ROAD (DOONSIDE), KINGSWAY (WARNER BEACH), ALEXANDER ROAD, BEACH ROAD, MIDDLETON ROAD, GORDON ROAD, WINKELSPRUIT ROAD, OCEANVIEW ROAD, OLD MAIN ROAD, ELIZABETH AVENUE, WILLIAM BROWN ROAD TO SHIDS AHOY IN ULLIAM ABOWN BOAD (UL OVO BEACH) TO SHIPS AHOY IN WILLIAM BROWN ROAD (ILLOVO BEACH). ROUTE C:

FROM SHIPS AHOY WILLIAM BROWN ROAD (ILLOVO BEACH), ELIZABETH AVE, MAIN ROAD, OCEANVIEW ROAD, WINKELSPRUIT ROAD, KINGSWAY ROAD, MAIN ROAD (DOONSIDE), ROCKVIEW ROAD, KINGSWAY, ADAMS ROAD, NATIONAL ROAD N2, SOUTHERN FREEWAY M4, VICTORIA EMBANKMENT, FIELD STREET, PINE STREET, GREY STREET, BROAD STREET, ALEXANDRA STREET, SOUTHERN FREEWAY M4, NATIONAL ROAD N2, LOUIS BOTHA TURNOFF RIGHT ACROSS NATIONAL ROAD N2 INTO R102, PROSPECTON ROAD, KINGSWAY (WARNER BEACH), WINKELSPRUIT ROAD, OCEAN VIEW ROAD, OLD MAIN ROAD, ELIZABETH AVE., WILLIAM BROWN ROAD TERMINUS AT SHIPS AHOY, WILLIAM BROWN ROAD. ROUTES A, B AND C ARE SUBJECT TO THE CONDITION THAT ON OUTWARD TRIPS FROM SOUTH COAST NO PASSENGERS WILL BE PICKED UP WITHIN TUE MUNICIPAL ADEA OF DUPDAN AND ON POTUTION THAT ON OUTWARD TRIPS FROM SOUTH COAST NO PASSENGERS WILL BE PICKED UP VITHIN THE MUNICIPAL AREA OF DURBAN AND ON RETURN TRIPS FROM DURBAN NO PASSENGERS WILL BE OFF LOADED WITHIN THE MUNICIPALITY OF

DURBAN. PERSONS WHO HAVE ORGANISED THEMSELVES INTO A GROUP, AND THEIR PERSONAL EFFECT:

TENSONS WHO HAVE ONGAINSED I THEMSELVES INTO A GHOUP, AND THEIR PERSONAL EFFECT: FROM: GUS BROWN ROAD, WARNER BEACH TO POINTS WITHIN AN AREA WITH A RADIUS OF 200 (TWO HUNDRED KILOMETRES FROM GUS BROWN ROAD, WARNER BEACH AND RETURN. SUBJECT TO THE EXPLICIT CONDITION THAT THE CONVEYANCE OF SUCH A GROUP OF PERSONS MAY ONLY BE UNDERTAKEN IF THE SAME GROUP OF PERSONS UNDERTAKE THE FORWARD JOURNEY AND THE RETURN JOURNEY AS A PARTY FOR THE EXCLUSIVE MUTUAL PURPOSE TO ATTEND ONE OR MORE OF THE FOLLOWING OCCASIONS: (I) A WEDDING;

ÚÍ) A FUNERAL

(III) A RELIGIOUS GATHERING; (IV) A SPORT MEETING, EITHER AS COMPETITORS OR AS SPECTATORS

(V) A PANIC OR ANY OTHER SIMILAR FORM OR ORGANISED AMUSEMENTS OR RECREATION.

	transport Department: Transport Province of KwaZulu-Natal		GAZETTE LGKZNG38-2022-DEC REGION: ALL
1)	Application Number: APP0145922	2)	Gazette Number: LGKZNG38-2022-DEC
3)	Applicant: GI SHEZI ID NO. 4806200673081 Association: UMLAZI A B C AND W TAXI OWNERS ASSOCIATION	4)	Applicant Address: Z1801 ITSHITSHI AVENUE UMLAZI 4066
5)	Existing Licence Holder: AM SHEZI ID NO. 6805075536082	6)	Existing Licence Holder Address: Y 1614 UMLAZI TOWNSHIP PO UMLAZI KWA-ZULU NATAL 4031
7)	Type of application: DECEASED TRANSFER AND NEW OPERATING LICENCE	G 8)	Operating Licence Number: LGKZN1203000574
9)	Vehicle Type: MINIBUS TAXI	10)	1 X 9-16 (SEATED) + 0 (STANDING)
11)	Region: NINGIZMU 2		
12.1	2202IR21004R00049309 - EMAWELENI TO DURBAN METRO FROM EMAWELENI TAXI RANK ALONG ANY OF THE ROUTES TO MANGO: HIMALAYAS ROAD OFF RAMP, RIGHT INTO HIMALAYAS ROAD, LEFT INTO INTO POINT ROAD, RIGHT INTO BAY TERRACE, RIGHT INTO SHEPSTONE THE RANK IN RUSSELL STREET FROM EMAWELWENI TAXI RANK ALONG ANY OF THE ROUTES INTO AND AND RETURN, TURNING RIGHT INTO MANGOSUTHU HIGHWAY, LEFT INT EZIMBUZINI TAXI RANK AND RETURN TO EMAWELWENI TAXI RANK ALON DURBAN TO UMLAZI (A,B,C & W) "FROM THE TAXI RANK ALON DURBAN TO UMLAZI (A,B,C & W) "GROM THE TAXI RANK NO RUSSELL ST ROAD, INTO CHIEF ALBERT LUTHULI FREEWAY (M4), INTO MANGOSUTHI SOLOMON MAHLANGU ROAD, AND PROCEED ALONG ANY OF ROUTES IN FROM EZIMBUZINI TAXI RANK, RIGHT INTO PRINCE MCWAYIZENI ROAD, RIGHT INTO SOLOMON MAHLANGU ROAD, LEFT INTO VENIYENI ROAD AN	D CHIEF ALE E ROAD, LEF D ALONG MA TO SIBUSISO NG THE SAN TREET, ALO U HIGHWAY N REVERSE INTO SIBUS	BERT LUTHULI FREEWAY (M4), RIGHT INTO WEST STREET, RIGHT TT INTO PINE STREET, INTO RUSSELL STREET, AND PROCEED TO ANGOSUTHU HIGHWAY, LEFT INTO PRINCE MSHIYENI HOSPITAL D MDAKANE ROAD, INTO PRINCE MCWAYIZENI ROAD, PROCEED TO ME ROUTE IN REVERSE."4. RETURN JOURNEY: ING RUSSELL STREET, LEFT INTO LEOPOLD STREET, INTO MARKET ((M30) OFF RAMP, INTO MANGOSUTHU HIGHWAY, RIGHT INTO SISO MADAKANE ROAD, LEFT INTO MANGOSUTHU HIGHWAY,
12.2	2202IR238ZQM00049307 - UMLAZI TO MANGOSUTHU HIGHWAY FROM EMAWELENI TAXI RANK (ON ROAD 2003), ALONG ROAD 2003, RIGI NO.304, RIGHT INTO VENIYENI, RIGHT INTO SOLOMON MAHLANGU, LEFT		
12.3	2202IR238Z2U00049308 - EMAWELENI TO MANGOSUTHU HIGHWAY FROM EMAWELWENI TAXI RANK (ON ROAD 2003) ALONG ROAD 2003, LEI SOLOMON MAHLANGU, LEFT INTO MANGOSUTHU HIGHWAY.	FT INTO VE	NIYENI ROAD, RIGHT INTO ROAD NO.403 AND RETURN, RIGHT INTO
12.4	21004R2202IR00049310 - DURBAN TO UMLAZI (A,B,C & W) FROM THE TAXI RANK ON RUSSELL STREET, ALONG RUSSELL STREET, LUTHULI FREEWAY (M4), INTO MANGOSUTHU HIGHWAY (M30) OFF RAMI AND PROCEED ALONG ANY OF ROUTES (1) OR (2) IN REVERSE TO THE S EZINMBUZINI TO UMLAZI (A, B, C & W) FROM EZIMBUZINI TAXI RANK, RIGHT INTO PRINCE MCWAYIZENI ROAD, RIGHT INTO SOLOMON MAHLANGU ROAD, LEFT INTO VENIYENI ROAD AN	P, INTO MAN STARTING F INTO SIBUS	NGOSUTHU HIGHWAY, RIGHT INTO SOLOMON MAHLANGU ROAD, POINT. SISO MADAKANE ROAD, LEFT INTO MANGOSUTHU HIGHWAY,

		transport Department: Transport Province of KwaZulu-Natal		GAZETTE LGKZNG38-2022-DEC REGION: ALL
1)	Application Nun	iber: APP0145925	2)	Gazette Number: LGKZNG38-2022-DEC
3)	Applicant: GI SH ID NO. 48062006 Association: UN		4)	Applicant Address: Z1801 ITSHITSHI AVENUE P.O. UMLAZI 4031
5)	Existing Licence ID NO. 68050755	e Holder: AM SHEZI 36082	6)	Existing Licence Holder Address: Y 1614 UMLAZI TOWNSHIP PO UMLAZI KWA-ZULU NATAL 4031
7)	Type of applicat LICENCE	ion: DECEASED TRANSFER AND NEW OPERATING	8)	Operating Licence Number: LGKZN1203000074
9)	Vehicle Type: M	INIBUS	10)	1 X 15 (SEATED) + 0 (STANDING)
11)	Region: NINGIZI	MU 2		
12.1	FROM EMAWELE	049307 - UMLAZI TO MANGOSUTHU HIGHWAY ENI TAXI RANK (ON ROAD 2003), ALONG ROAD 2003, RIGHT NTO VENIYENI, RIGHT INTO SOLOMON MAHLANGU, LEFT IN		ESSING MABASO ROAD, RIGHT INTO ROAD 336, RIGHT INTO ROAD GOSUTHU HIGHWAY.
12.2	FROM EMAWEL	049308 - EMAWELENI TO MANGOSUTHU HIGHWAY VENI TAXI RANK (ON ROAD 2003) ALONG ROAD 2003, LEFT ANGU, LEFT INTO MANGOSUTHU HIGHWAY.	INTO VE	NIYENI ROAD, RIGHT INTO ROAD NO.403 AND RETURN, RIGHT INTO
12.3	FROM THE TAXI LUTHULI FREEW AND PROCEED EZINMBUZINI TO FROM EZIMBUZI	/AY (M4), INTO MANGOSUTHÚ HIGHWAY (M30) OFF RAMP, II ALONG ANY OF ROUTES (1) OR (2) IN REVERSE TO THE STA 9 UMLAZI (A, B, C & W)	NTO MAN ARTING F TO SIBUS	SISO MADAKANE ROAD, LEFT INTO MANGOSUTHU HIGHWAY,

		transport Department: Transport Province of KwaZulu-Natal		GAZETTE LGKZNG38-2022-DEC REGION: ALL
1)	Application Nur	nber: APP0146190	2)	Gazette Number: LGKZNG38-2022-DEC
3)	Applicant: R PF ID NO. 6310185 Association: NO	175087	4)	Applicant Address: 31 CRIMLEN PLACE LENHAM PHOENIX 4068
5)	Existing Licenc ID NO. NOT APF	e Holder: NOT APPLICABLE PLICABLE	6)	Existing Licence Holder Address: NOT APPLICABLE
7)	Type of application	tion: NEW OPERATING LICENCE	8)	Operating Licence Number: 1263566
9)	Vehicle Type: B	US	10)	1 X 59 (SEATED) + 20 (STANDING)
11)	Region: ETHEK	WENI AND ILEMBE	-	
	FROM ULAAS W VICTORIA STRE SWALES DRIVE VARIOUS BUS F PERSONS AND FROM ULAAS W VICTORIA STRE SWALES DRIVE ALTERNATIVEL WARWICK AVER A) SOLDIERS W B) SOLDIERS W C) SOLDIERS W C) SOLDIERS W C) SOLDIERS W C) SOLDIERS W C) SOLDIERS W B) SOLDIERS W C) SOLDIER	ET BUS RANK, VIA UNNAMED ROADS, HAVENSIDE DRIV, SARNIA ROAD, UMBILO ROAD, GALE STREET, WARWIC IOUTES – UMLAAS WATER WORKS TO VICTORIA STREE THEIR PERSONAL EFFECTS: (ATER WORKS (PILLAYS HOUSE THROUGH TO SILVERG) (ET BUS RANK) VIA UNNAMED ROADS, HAVENSIDE DRIV (SARNIA ROAD, UMBILO ROAD, GALE STREET, WARWIC Y: NUE, ALICE STREET, GREY STREET, VICTORIA STREET T AY BUS RANK, QUEEN STREET, RUSSEL STREET, LEOP AY BUS RANK, QUEEN STREET, RUSSEL STREET, LEOP AY BUS RANK, QUEEN STREET, ALBERT STREET, LEOP AY BUS RANK, QUEEN STREET, RUSSEL STREET, LEOP AY BUS RANK, QUEEN STREET, RUSSEL STREET, LEOP AY BUS RANK, QUEEN STREET, RUSSEL STREET, LEOP AY BUS RANK, QUEEN STREET, NICTORIA STREET AY BUS RANK, QUEEN STREET, NICTORIA STREET AY BUS RANK, QUEEN STREET, RUSSEL STREET, LEOP AY BUS RANK, QUEEN STREET, RUSSEL STREET, LEOP AY BUS RANK, QUEEN STREET, ALBERT STREET, LEOP AY BUS RANK, AND PROCEED TO END POINT. THEIR PERSONAL EFFECTS FROM CHATSWORTH UNIT ASTREET, CONTHAT AND PASSENGERS BE PICKED UP COBS OR CLAIRWOOD BE SET DOWN AT ANY POINT ON AIRWOOD. HAVE ORGANISED THEMSELVES INTO A GROUP AND T ORTH TO POINTS WITHIN THE PROVINCE OF NATAL ANI 4E EXPLIC	/E, HIGGINS: CX AVENUE, T BUS RANH /E, HIGGINS: CX AVENUE, TO SOLDIER DOLD STREET, OLD STREET, OLD STREET, OLD STREET OLD STREET STREET STREET STREET STREET STREET STREET STREET STREET ST	K WAL POINT AT BHIMSONS HOUSE INTERSECTION TO DURBAN ON HIGHWAY, GRIMSBY ROAD, SOUTH COAST ROAD, EDWIN VICTORIA STREET TO BUS RANK OR IS WAY BUS RANK AND RETURN VIA: MARKET ROAD, WARWICK AVENUE, OR T, MARKET ROAD, WARWICK AVENUE, OR T, MARKET ROAD, WARWICK AVENUE, OR T, MARKET ROAD, WARWICK AVENUE, IBAN (VICTORIA STREET BUS RANK) VIA MARBLE ARCH, DUTH COAST ROAD, EDWIN SWALES DRIVE, SARNIA ROAD/UMBILO IS WAY BUS RANK AND RETURN VIA: MARKET ROAD, WARWICK AVENUE. T, MARKET ROAD, WARWICK AVENUE. T, MARKET ROAD, WARWICK AVENUE. T, MARKET ROAD, WARWICK AVENUE. WIN SWALES DRIVE, SOUTH COAST ROAD, GRIMSBY ROAD, LE ARCH, STATESMAN DRIVE, HAVENSIDE DRIVE, HIGGINSON (CK/ CHAMBERLAIN/ JACOBS/ DAYA/ SIDAR ROADS TO ITS ROADS AND ROUTES DESCRIBED ABOVE TO TERMINAL POINTS UTH COAST ROAD OR ANY OTHER ROADS LEADING THROUGH 1 COAST ROAD OR THE ROADS LEADING THROUGH MEREBANK, ONAL EFFECTS: SWORTH. JP OF PERSONS MAY ONLY BE UNDERTAKEN IF THE SAME GROUP AS A PARTY FOR THE EXCLUSIVE MUTUAL PURPOSE TO ATTEND

		transport Department: Transport Province of KwaZulu-Natal		GAZETTE LGKZNG38-2022-DEC REGION: ALL
1)	Application Nun	nber: APP0138434	2)	Gazette Number: LGKZNG38-2022-DEC
3)	Applicant: NZP ID NO. 83070204 Association: NC	133083	4)	Applicant Address: P O BOX 546 ULUNDI 3838
5)	Existing Licence ID NO. NOT APP	e Holder: NOT APPLICABLE PLICABLE	6)	Existing Licence Holder Address: NOT APPLICABLE
7)	Type of applicat	ion: NEW OPERATING LICENCE	8)	Operating Licence Number: NOTAVAILABLE
9)	Vehicle Type: O	THER	10)	1 X 0 (SEATED)
11)	Region: ZULULA	AND		
12.1	KWAKHUMALO I FROM KHUMALO STATION THE C PICK UP FOUR C AMAHLABATHIN PROCEED ON R DROP OFF TWO	AR PICK UP CHILDREN THEN PROCEED TO KWAN CHILDREN THEN PROCEED TO JOIN R66 ROAD GOI I AT MAHLABATHINI HIGH SCHOOL DROP OFF ONE 66 AND TURN LEFT TO JOIN MNYAMANA ROAD TH	REN TO MHLONG GILAZI AREA PICK ING TO MAHLABA E CHILD AND PRO EN TURN RIGHT T	O HOME PICK UP TWO CHILDREN THEN TO ESILAHLENI PICK UP (X UP POINT PICK TWO CHILDREN, TO KWA PHINDANGENE AREA THINI PRIMARY SCHOOL DROP OFF FOUR CHILDREN AT CEED TO NSIKAYENDLU HIGH SCHOOL DROP OFF ONE CHILD AND O JOIN UMFOLOZI STREET TO MASIBUMBANE HIGH SCHOOL

		transport Department: Transport Province of KwaZulu-Natal		GAZETTE LGKZNG38-2022-DEC REGION: ALL
1)	Application Nun	nber: APP0146411	2)	Gazette Number: LGKZNG38-2022-DEC
3)	Applicant: B ZU ID NO. 77041554 Association: KW		4)	Applicant Address: P O BOX 305 KWAMBONAMBI 3915
5)	Existing Licence ID NO. NOT APF	e Holder: NOT APPLICABLE [•] LICABLE	6)	Existing Licence Holder Address: NOT APPLICABLE
7)	Type of applicat	tion: NEW OPERATING LICENCE	8)	Operating Licence Number: NOTAVAILABLE
9)	Vehicle Type: M	INIBUS	10)	1 X 13 (SEATED) + 0 (STANDING)
11)	Region: KING C	ETSHWAYO		
12.1	2207UV22074410055893 - KWAMBONAMBI TO MTUBATUBA FROM KWAMBONAMBI TAXI RANK IN REGIA STREET AT KWAMBONAMBI, GO DOWN THE ROAD (REGIA STREET), TURN RIGHT INTO P232, GO DOWN THE ROAD, TURN LEFT INTO N2 FREEWAY, PASS PENICUICK, TEZA, SAFARI, KWAMSANI. ALTERNATIVE: FROM KWAMBONAMBI TAXI RANK IN REGIA STREET AT KWAMBONAMBI, GO DOWN THE ROAD (REGIA STREET), TURN RIGHT INTO P232, GO DOWN THE ROAD, TURN LEFT ONTO N2 FREEWAY, PASS PENICUICK, TEZA, SAFARI, KWAMSANI, TURN RIGHT INTO R618, RIGHT INTO P232, GO DOWN THE ROAD, TURN LEFT ONTO N2 FREEWAY, PASS PENICUICK, TEZA, SAFARI, KWAMSANI, TURN RIGHT INTO R618, RIGHT INTO THE PLATZA RANK, OFFLOAD AND REFURN WITHOUT PASSENGERS.			
12.2	FROM SOKHULL	0055891 - SOKHULU TO KWAMBONAMBI J TAXI RANK, GO DOWN MAPHELANE ROAD, PASS CAS EEWAY, GO UP P232 ROAD, TURN LEFT TO REGIA STRE		VILL, PASS MALANGA PAN, PASS QEDUSIZI BOTTLE STORE, GO IN THE ROAD TO KWAMBONAMBI TAXI RANK.
12.3	2207UV2207W310055890 - KWAMBONAMBI TO RICHARDS BAY FROM KWAMBONAMBI TAXI RANK IN REGIA STREET AT KWAMBONAMBI, GO DOWN THE ROAD (REGIA STREET), TURN RIGHT TO P232, GO DOWN TURN LEFT TO N2 FREEWAY, GO DOWN PASS MPOSA, PASS ENSELENI, TURN LEFT TO D249, GO UP THE ROAD TURNING LEFT TO KRUGERRAND ROAD, GO DOWN TO CBD TAXI RANK AT RICHARDS BAY, OFFLOAD AND RETURN WITH PASSENGERS			
12.4	2207UV2209Q910055894 - KWAMBONAMBI TO NHLABANE RESERVE FROM KWAMBONAMBI TAXI RANK IN REGIA STREET, GO DOWN THE ROAD (REGIA STREET), TURN RIGHT INTO P232, GO DOWN, TURN LEFT ONTO N FREEWAY, TURN RIGHT INTO TANER ROAD, GO DOWN TO B-RANK, OFFLOAD AND RETURN WITHOUT PASSENGERS.			

2		transport Department: Transport Province of KwaZulu-Natal		GAZETTE LGKZNG38-2022-DEC REGION: ALL
1)	Application Nun	nber: APP0146412	2)	Gazette Number: LGKZNG38-2022-DEC
3)	Applicant: PN M ID NO. 62032755 Association: KV		4)	Applicant Address: PO BOX 569 KWAMBONAMBI 3915
5)	Existing Licence ID NO. NOT APF	e Holder: NOT APPLICABLE LICABLE	6)	Existing Licence Holder Address: NOT APPLICABLE
7)	Type of applicat	ion: NEW OPERATING LICENCE	8)	Operating Licence Number: NOTAVAILABLE
9)	Vehicle Type: M	INIBUS	10)	1 X 14 (SEATED) + 0 (STANDING)
11)	Region: KING C	ETSHWAYO		
12.1	2207UV22074410	0055893 - KWAMBONAMBI TO MTUBATUBA		
	THE ROAD, TUR ALTERNATIVE:	N LEFT INTO N2 FREEWAY, PASS PENICUICK, TEZA, S	AFARI, KWAM	
	THE ROAD, TUR			THE ROAD (REGIA STREET), TURN RIGHT INTO P232, GO DOWN ISANI, TURN RIGHT INTO R618, RIGHT INTO THE PLATZA RANK,
12.2	2207UV2207UV0	0055891 - SOKHULU TO KWAMBONAMBI		
		J TAXI RANK, GO DOWN MAPHELANE ROAD, PASS CAS EEWAY, GO UP P232 ROAD, TURN LEFT TO REGIA STR		IILL, PASS MALANGA PAN, PASS QEDUSIZI BOTTLE STORE, GO N THE ROAD TO KWAMBONAMBI TAXI RANK.
12.3	2207UV2207W31	0055890 - KWAMBONAMBI TO RICHARDS BAY		
	TURN LEFT TO N		NI, TURN LEFT	THE ROAD (REGIA STREET), TURN RIGHT TO P232, GO DOWN TO D249, GO UP THE ROAD TURNING LEFT TO KRUGERRAND ITH PASSENGERS
12.4	2207UV2209Q91	0055894 - KWAMBONAMBI TO NHLABANE RESERVE		
	FROM KWAMBO FREEWAY, TURI	NAMBI TAXI RANK IN REGIA STREET, GO DOWN THE F N RIGHT INTO TANER ROAD, GO DOWN TO B-RANK, OI	ROAD (REGIA S	STREET), TURN RIGHT INTO P232, GO DOWN, TURN LEFT ONTO N2 RETURN WITHOUT PASSENGERS.
	FREEWAY, TURI	N RIGHT INTO TANER ROAD, GO DOWN TO B-RANK, OI	FFLOAD AND F	RETURN WITHOUT PASSENGERS.

		transport Department: Transport Province of KwaZulu-Natal		GAZETTE LGKZNG38-2022-DEC REGION: ALL
1)	Application Nur	nber: APP0146414	2)	Gazette Number: LGKZNG38-2022-DEC
3)	Applicant: JT SI ID NO. 64051557 Association: KV		4)	Applicant Address: P O BOX 620 KWAMBONAMBI 3915
5)	Existing Licence ID NO. NOT APP	e Holder: NOT APPLICABLE PLICABLE	6)	Existing Licence Holder Address: NOT APPLICABLE
7)	Type of applicat	tion: NEW OPERATING LICENCE	8)	Operating Licence Number: NOTAVAILABLE
9)	Vehicle Type: M	IINIBUS	10)	1 X 13 (SEATED) + 0 (STANDING)
11)	Region: KING C	ETSHWAYO		
12.1	FROM KWAMBC THE ROAD, TUR ALTERNATIVE: FROM KWAMBC THE ROAD, TUR	IN LEFT INTO N2 FREEWAY, PASS PENICUICK, TEZA, S	AFARI, KWAM	THE ROAD (REGIA STREET), TURN RIGHT INTO P232, GO DOWN SANI. THE ROAD (REGIA STREET), TURN RIGHT INTO P232, GO DOWN NSANI, TURN RIGHT INTO R618, RIGHT INTO THE PLATZA RANK,
12.2	FROM SOKHULU	0055891 - SOKHULU TO KWAMBONAMBI J TAXI RANK, GO DOWN MAPHELANE ROAD, PASS CAS EEWAY, GO UP P232 ROAD, TURN LEFT TO REGIA STR		MILL, PASS MALANGA PAN, PASS QEDUSIZI BOTTLE STORE, GO IN THE ROAD TO KWAMBONAMBI TAXI RANK.
12.3	2207UV2207W310055890 - KWAMBONAMBI TO RICHARDS BAY FROM KWAMBONAMBI TAXI RANK IN REGIA STREET AT KWAMBONAMBI, GO DOWN THE ROAD (REGIA STREET), TURN RIGHT TO P232, GO DOWN TURN LEFT TO N2 FREEWAY, GO DOWN PASS MPOSA, PASS ENSELENI, TURN LEFT TO D249, GO UP THE ROAD TURNING LEFT TO KRUGERRAND ROAD, GO DOWN TO CBD TAXI RANK AT RICHARDS BAY, OFFLOAD AND RETURN WITH PASSENGERS			
12.4	2207UV2209Q910055894 - KWAMBONAMBI TO NHLABANE RESERVE FROM KWAMBONAMBI TAXI RANK IN REGIA STREET, GO DOWN THE ROAD (REGIA STREET), TURN RIGHT INTO P232, GO DOWN, TURN LEFT ONTO N FREEWAY, TURN RIGHT INTO TANER ROAD, GO DOWN TO B-RANK, OFFLOAD AND RETURN WITHOUT PASSENGERS.			

		transport Department: Transport Province of KwaZulu-Natal		GAZETTE LGKZNG38-2022-DEC REGION: ALL
1)	Application Num	ber: APP0146415	2)	Gazette Number: LGKZNG38-2022-DEC
-,	Applicant: TS M ID NO. 87053154 Association: KW		4)	Applicant Address: P O BOX 284 KWAMBONAMBI 3915
	Existing Licence ID NO. NOT APP	• Holder: NOT APPLICABLE LICABLE	6)	Existing Licence Holder Address: NOT APPLICABLE
7)	Type of applicat	ion: NEW OPERATING LICENCE	8)	Operating Licence Number: NOTAVAILABLE
9)	Vehicle Type: M	INIBUS	10)	1 X 15 (SEATED) + 0 (STANDING)
11)	Region: KING CI	ETSHWAYO		
12.1	2207UV22074410	055893 - KWAMBONAMBI TO MTUBATUBA		
	THE ROAD, TUR	NAMBI TAXI RANK IN REGIA STREET AT KWAMBON N LEFT INTO N2 FREEWAY, PASS PENICUICK, TEZA		THE ROAD (REGIA STREET), TURN RIGHT INTO P232, GO DOWN SANI.
	THE ROAD, TUR			THE ROAD (REGIA STREET), TURN RIGHT INTO P232, GO DOWN NSANI, TURN RIGHT INTO R618, RIGHT INTO THE PLATZA RANK,
12.2	2207UV2207UV0	0055891 - SOKHULU TO KWAMBONAMBI		
		I TAXI RANK, GO DOWN MAPHELANE ROAD, PASS (EWAY, GO UP P232 ROAD, TURN LEFT TO REGIA S		MILL, PASS MALANGA PAN, PASS QEDUSIZI BOTTLE STORE, GO IN THE ROAD TO KWAMBONAMBI TAXI RANK.
12.3	2207UV2207W31	0055890 - KWAMBONAMBI TO RICHARDS BAY		
	TURN LEFT TO N		LENI, TURN LEFT	THE ROAD (REGIA STREET), TURN RIGHT TO P232, GO DOWN I TO D249, GO UP THE ROAD TURNING LEFT TO KRUGERRAND /ITH PASSENGERS
12.4	2207UV2209Q910	0055894 - KWAMBONAMBI TO NHLABANE RESERVE		
	FROM KWAMBONAMBI TAXI RANK IN REGIA STREET, GO DOWN THE ROAD (REGIA STREET), TURN RIGHT INTO P232, GO DOWN, TURN LEFT ONTO N2 FREEWAY, TURN RIGHT INTO TANER ROAD, GO DOWN TO B-RANK, OFFLOAD AND RETURN WITHOUT PASSENGERS.			

		transport Department: Transport Province of KwaZulu-Natal		GAZETTE LGKZNG38-2022-DEC REGION: ALL
1)	Application Nun	nber: APP0146416	2)	Gazette Number: LGKZNG38-2022-DEC
3)	Applicant: WI M ID NO. 87071756 Association: KW		4)	Applicant Address: P O BOX 41 KWAMBONAMBI 3915
5)	Existing Licence ID NO. NOT APF	e Holder: NOT APPLICABLE PLICABLE	6)	Existing Licence Holder Address: NOT APPLICABLE
7)	Type of applicat	ion: NEW OPERATING LICENCE	8)	Operating Licence Number: NOTAVAILABLE
9)	Vehicle Type: M	INIBUS	10)	1 X 15 (SEATED) + 0 (STANDING)
11)	Region: KING C	ETSHWAYO		
12.1	FROM KWAMBO THE ROAD, TUR ALTERNATIVE: FROM KWAMBO THE ROAD, TUR	N LEFT INTO N2 FREEWAY, PASS PENICUICK, TEZA, S NAMBI TAXI RANK IN REGIA STREET AT KWAMBONAN	SAFARI, KWAM 11BI, GO DOWN	THE ROAD (REGIA STREET), TURN RIGHT INTO P232, GO DOWN ISANI. THE ROAD (REGIA STREET), TURN RIGHT INTO P232, GO DOWN NSANI, TURN RIGHT INTO R618, RIGHT INTO THE PLATZA RANK,
12.2	FROM SOKHULL	0055891 - SOKHULU TO KWAMBONAMBI J TAXI RANK, GO DOWN MAPHELANE ROAD, PASS CA EEWAY, GO UP P232 ROAD, TURN LEFT TO REGIA STF		VILL, PASS MALANGA PAN, PASS QEDUSIZI BOTTLE STORE, GO IN THE ROAD TO KWAMBONAMBI TAXI RANK.
12.3	2207UV2207W310055890 - KWAMBONAMBI TO RICHARDS BAY FROM KWAMBONAMBI TAXI RANK IN REGIA STREET AT KWAMBONAMBI, GO DOWN THE ROAD (REGIA STREET), TURN RIGHT TO P232, GO DOWN TURN LEFT TO N2 FREEWAY, GO DOWN PASS MPOSA, PASS ENSELENI, TURN LEFT TO D249, GO UP THE ROAD TURNING LEFT TO KRUGERRAND ROAD, GO DOWN TO CBD TAXI RANK AT RICHARDS BAY, OFFLOAD AND RETURN WITH PASSENGERS			
12.4	2207UV2209Q910055894 - KWAMBONAMBI TO NHLABANE RESERVE FROM KWAMBONAMBI TAXI RANK IN REGIA STREET, GO DOWN THE ROAD (REGIA STREET), TURN RIGHT INTO P232, GO DOWN, TURN LEFT ONTO N FREEWAY, TURN RIGHT INTO TANER ROAD, GO DOWN TO B-RANK, OFFLOAD AND RETURN WITHOUT PASSENGERS.			

		transport Department: Transport Province of KwaZulu-Natal		GAZETTE LGKZNG38-2022-DEC REGION: ALL
1)	Application Nun	nber: APP0146418	2)	Gazette Number: LGKZNG38-2022-DEC
3)	Applicant: XJ M ID NO. 85092364 Association: KW		4)	Applicant Address: P O BOX 284 KWAMBONAMBI 3915
5)	Existing Licence ID NO. NOT APP	e Holder: NOT APPLICABLE PLICABLE	6)	Existing Licence Holder Address: NOT APPLICABLE
7)	Type of applicat	tion: NEW OPERATING LICENCE	8)	Operating Licence Number: NOTAVAILABLE
9)	Vehicle Type: M	INIBUS	10)	1 X 15 (SEATED) + 0 (STANDING)
11)	Region: KING C	ETSHWAYO		
12.1	2207UV22074410	0055893 - KWAMBONAMBI TO MTUBATUBA		
		NAMBI TAXI RANK IN REGIA STREET AT KWAMBON N LEFT INTO N2 FREEWAY, PASS PENICUICK, TEZA		THE ROAD (REGIA STREET), TURN RIGHT INTO P232, GO DOWN ISANI.
	THE ROAD, TUR			THE ROAD (REGIA STREET), TURN RIGHT INTO P232, GO DOWN NSANI, TURN RIGHT INTO R618, RIGHT INTO THE PLATZA RANK,
12.2	2207UV2207UV0	0055891 - SOKHULU TO KWAMBONAMBI		
		J TAXI RANK, GO DOWN MAPHELANE ROAD, PASS (EEWAY, GO UP P232 ROAD, TURN LEFT TO REGIA S		VILL, PASS MALANGA PAN, PASS QEDUSIZI BOTTLE STORE, GO /N THE ROAD TO KWAMBONAMBI TAXI RANK.
12.3	2207UV2207W31	0055890 - KWAMBONAMBI TO RICHARDS BAY		
	TURN LEFT TO N		LENI, TURN LEFT	THE ROAD (REGIA STREET), TURN RIGHT TO P232, GO DOWN T TO D249, GO UP THE ROAD TURNING LEFT TO KRUGERRAND /ITH PASSENGERS
12.4	2207UV2209Q91	0055894 - KWAMBONAMBI TO NHLABANE RESERVE		
	FROM KWAMBONAMBI TAXI RANK IN REGIA STREET, GO DOWN THE ROAD (REGIA STREET), TURN RIGHT INTO P232, GO DOWN, TURN LEFT ONTO N2 FREEWAY, TURN RIGHT INTO TANER ROAD, GO DOWN TO B-RANK, OFFLOAD AND RETURN WITHOUT PASSENGERS.			

		transport Department: Transport Province of KwaZulu-Natal		GAZETTE LGKZNG38-2022-DEC REGION: ALL
1)	Application Nun	nber: APP0146419	2)	Gazette Number: LGKZNG38-2022-DEC
3)	Applicant: ET KI ID NO. 77080504 Association: KW		4)	Applicant Address: P O BOX 731 EMPANGENI 3880
5)	Existing Licence ID NO. NOT APF	e Holder: NOT APPLICABLE 'LICABLE	6)	Existing Licence Holder Address: NOT APPLICABLE
7)	Type of applicat	tion: NEW OPERATING LICENCE	8)	Operating Licence Number: NOTAVAILABLE
9)	Vehicle Type: M	INIBUS	10)	1 X 13 (SEATED) + 0 (STANDING)
11)	Region: KING C	ETSHWAYO		
12.1	2207UV22074410055893 - KWAMBONAMBI TO MTUBATUBA FROM KWAMBONAMBI TAXI RANK IN REGIA STREET AT KWAMBONAMBI, GO DOWN THE ROAD (REGIA STREET), TURN RIGHT INTO P232, GO DOWN THE ROAD, TURN LEFT INTO N2 FREEWAY, PASS PENICUICK, TEZA, SAFARI, KWAMSANI. ALTERNATIVE: FROM KWAMBONAMBI TAXI RANK IN REGIA STREET AT KWAMBONAMBI, GO DOWN THE ROAD (REGIA STREET), TURN RIGHT INTO P232, GO DOWN THE ROAD, TURN LEFT ONTO N2 FREEWAY, PASS PENICUICK, TEZA, SAFARI, KWAMSANI, TURN RIGHT INTO R618, RIGHT INTO P232, GO DOWN THE ROAD, TURN LEFT ONTO N2 FREEWAY, PASS PENICUICK, TEZA, SAFARI, KWAMSANI, TURN RIGHT INTO R618, RIGHT INTO THE PLATZA RANK, OFFLOAD AND REFTURN WITHOUT PASSENGERS.			
12.2	FROM SOKHULL	0055891 - SOKHULU TO KWAMBONAMBI J TAXI RANK, GO DOWN MAPHELANE ROAD, PASS CAS EEWAY, GO UP P232 ROAD, TURN LEFT TO REGIA STR		MILL, PASS MALANGA PAN, PASS QEDUSIZI BOTTLE STORE, GO IN THE ROAD TO KWAMBONAMBI TAXI RANK.
12.3	2207UV2207W310055890 - KWAMBONAMBI TO RICHARDS BAY FROM KWAMBONAMBI TAXI RANK IN REGIA STREET AT KWAMBONAMBI, GO DOWN THE ROAD (REGIA STREET), TURN RIGHT TO P232, GO DOWN TURN LEFT TO N2 FREEWAY, GO DOWN PASS MPOSA, PASS ENSELENI, TURN LEFT TO D249, GO UP THE ROAD TURNING LEFT TO KRUGERRAND ROAD, GO DOWN TO CBD TAXI RANK AT RICHARDS BAY, OFFLOAD AND RETURN WITH PASSENGERS			
12.4	2207UV2209Q910055894 - KWAMBONAMBI TO NHLABANE RESERVE FROM KWAMBONAMBI TAXI RANK IN REGIA STREET, GO DOWN THE ROAD (REGIA STREET), TURN RIGHT INTO P232, GO DOWN, TURN LEFT ONTO N FREEWAY, TURN RIGHT INTO TANER ROAD, GO DOWN TO B-RANK, OFFLOAD AND RETURN WITHOUT PASSENGERS.			

×.	14			• • -
		transport		GAZETTE
9		Department:		LGKZNG38-2022-DEC
Ę		Transport Province of KwaZulu-Natal		REGION: ALL
1)	Application Nun	nber: APP0146452	2)	Gazette Number: LGKZNG38-2022-DEC
3)	Applicant: R BH ID NO. 80030650 Association: NC	064087	4)	Applicant Address: 22 WARANGAL ROAD MEREBANK 4052
5)	Existing Licence ID NO. NOT APP	Holder: NOT APPLICABLE	6)	Existing Licence Holder Address: NOT APPLICABLE
7)	Type of applicat	ion: NEW OPERATING LICENCE	8)	Operating Licence Number: 1285304
9)	Vehicle Type: B	US	10)	1 X 36+ (SEATED) + 0 (STANDING)
11)	Region: ETHEK	WENI AND ILEMBE		
12.1	ROUTE ONE M C MOODLEYS INNER: NEAR M OUTER: RAJMAH OUTWARDS M C MOODLEYS 601, 502, 501, 33 ALONG ROADS STREET, MOBEN ALTERNATIVELY LEICESTER ROA DHARWAR ROAI INWARDS RAJMAHAL ROA ALTERNATIVELY DHARWAR ROAI INWARDS RAJMAHAL ROA ALTERNATIVELY PENDLEBURY R SHALLCROSS ROUTE TWO CROSSMOOR S' INTO ROADS 600 HIGHWAY INTO TURN BACK AT ROAD 301 TO B/ HAVENSIDE STA SOUTH COAST F ALTERNATIVELY FROM VARIOUS RAJMAHAL ROA ALTERNATIVELY FROM VARIOUS RAJMAHAL ROA ALTERNATIVELY FROM VARIOUS RAJMAHAL HOT MOBENI HEIGHT MOBENI HEIGHT UNIT 3 TERMINU UNIT 1 TERMINU	6 (R.K. KHAN HOSPITAL), THEN INTO ROADS 301, 1020, 1 1012, 1009, ACROSS HIGGINSON HIGHWAY, INTO ROADS 1012, 1009, ACROSS HIGGINSON HIGHWAY, GRIMSB' 7 10, PENDLEBURY ROAD, S.A. CLOTHING, OVER THE BRID 0, RAJMAHAL ROAD TO TERMINAL POINT NEAR RAJMAH D, DHARWAR ROAD, HIMALAYA ROAD, OVER THE BRID 0, CAD TO GRIMSBY ROAD, HIGGINSON HIGHWAY, THENC 7 10 10 10 10 10 10 10 10 10 10 10 10 10	NK. JANK	ACROSS HIGGINSON HIGHWAY INTO ROADS 601,901, 751, 701, REN'S CLINIC AND CITY TREAUSURER'S OFFICE), THEN RETURN 11, 257, ROAD 101, ALONG 101 INTO IMPALA DRIVE, MERANTI UTH COAST. MEREBANK RAILWAY STATION INTO HIMALAYA ROAD TO JTH COAST ROAD. VARDS ROUTE TO TERMINAL POINT AT M C MOODLEYS STORE, SON HIGHWAY INTO ROADS 601, 901, 751, 701, 601, 502, 501, THEN TO ROAD 301, WESTCLIFFE STATION, ACROSS HIGGINSON 9 (CHILDREN'S CLINIC AND CITY TREAUSURER'S OFFICE), THEN 1020, ALONG ROAD 1020 ACROSS HIGGINSON HIGHWAY INTO AD 201, INTO ROADS 257, ROAD 101, ALONG ROAD 101 TO IEIGHTS DRIVE INTO HIGGINSON HIGHWAY, GRIMSBY ROAD, 1, INTO DHARWAR ROAD, BIKANER ROAD, BADULLA ROAD, RAJMAHAL HOTEL. S AND WHEN REQUIRED IN CONJUCTION WITH THE RAIL SERVICE. ATION 10N 17ION 15TATION ATION
	UNIT 6\7\9 TERM	IINUS CROSSMOOR STATION IINUS CHATSGLEN STATION	OUTE TO TE	RMINAL POINT AT CROSSMOOR STATION, UNIT 9, CHATSWORTH.

transport GAZETTE Department: LGKZNG38-2022-DEC Transport **REGION: ALL** Province of KwaZulu-Natal ROUTE THREE (B) CHATSWORTH, UNIT 11 TO JACOBS AND CLAIRWOOD INDUSTRIAL AREAS: OUTWARDS: FROM ROAD 1150, UNNAMED ROAD INTO ROADS, 1101, 1124, 935, 917, 601, 901, 751, 701, 601, INTO HIGGINSON HIGHWAY, GRIMSBY ROAD, SOUTH COAST BOAD ALTERNATIVELY LEICESTER ROAD, OVER THE BRIDGE INTO HIMALAYA ROAD, LANSDOWNE ROAD, LERWICK ROAD, CHAMBERLAIN ROAD, MILNE STREET, BALFOUR ROAD, JACOBS ROAD, DAYAL ROAD, SIRDAR ROAD, SOUTH COAST ROAD, GRIMSBY ROAD, HIGGINSON HIGHWAY TO TERMINAL POINT INWARDS ALONG SOUTH COAST ROAD, GRIMSBY ROAD, HIGGINSON HIGHWAY, THENCE VIA OUTWARDS TO TERMINAL POINT AT ROAD 1150, UNIT 11. ROUTE FOUR UNIT 11 TO AMALGAMATED PACKAGING INDUSTRIES LIMITED OUTWARDS ALONG UNNAMED TO ROADS 1101, 1124, 935, 917, 601, 901, 751, 701, 601, 502, 501, 336, 301, HIGGINSON HIGHWAY, GRIMSBY ROAD, LEICESTER ROAD, KYDOWN ROAD, SOUTH COAST ROAD, AMALGAMATED PACKAGING INDUSTRIES LTD. INWARDS SOUTH COAST BOAD, GRIMSBY BOAD, HIGGINSON HIGHWAY TO TERMINUS POINT. UNIT 9 TO S.A CLOTHING, SHOE CORPORATION, MAN ABOUT TOWN AND BEACON SWEETS OUTWARDS UNIT 9, ROUTE 917 TO S.A. CLOTHING, SHOE CORPORATION, MAN ABOUT TOWN AND BEACON SWEETS, DIRECT VIA ROADS 601, 901, 751, 701, 601, HIGGINSON HIGHWAY, GRIMBY ROAD, SOUTH COAST ROAD AND RETURN. ROUTE SIX UNIT 9, CHATSWORTH TO JACOBS AND CLAIRWOOD INDUSTRIAL AREA INNER: CHATSWORTH UNIT 9, 917 OUTER: JACOBS AND CLAIRWOOD INDUSTRIAL AREAS OUTWARDS COMMENCING AT ROAD 917, UNIT 9 CHATSWORTH ALONG ROAD 917, ACROSS HIGGINSON HIGHWAY INTO ROADS 601, 901, 751, 71, 601, THEN INTO HIGGINSON HIGHWAY ALONG HIGGINSON HIGHWAY, GRIMSBY ROAD, SOUTH COAST ROAD ALTERNATIVELY LEICESTER ROAD, PENDLEBURY ROAD THEN OVER THE BRIDGE INTI HIMALAYA ROAD, LANSDOWNE ROAD, LERWICK ROAD, CHAMBERLAIN ROAD, JACOBS ROAD, DAYAL ROAD, SIRDAR ROAD TO ITS JUNCTION EITH GRIMSBY ROAD, MOBENI INWARDS ALONG SOUTH COAST ROAD, GRIMSBY ROAD, HIGGINSON HIGHWAY, THENCE VIA OUTWARDS ROUTE TO TERMINAL POINT AT ROAD 917, UNIT 9 CHATSWORTH. ROUTE SEVEN UNIT 7 CHATSWORTH TO JACOBS AND CLAIRWOOD INDUSTRIAL AREA OUTWARDS ALONG ROAD 701 TO IT'S JUNCTION WITH THE SLIPWAY, ALONG THE SLIPWAY TO IT'S JUNCTION WITH HIGGINSON HIGHWAY. TO ITS JUNCTION ROUTE EIGHT (A) CROSSMOOR STATION, UNIT 11 CHATSWORTH TO PINETOWN, NEW GERMANY INDUSTRIAL AREA AND PINETOWN HILL STREET BUS RANK. OUTWARDS OUTWARDS FROM UNIT 11, CROSSMOOR RAILWAY STATION ALONG ROADS 1121, 935, 1101, 1117, 1118, HIMALAYA ROAD DRIVE, KLAARWATER ROAD, ROAD 1101, UNNAMED ROAD, HIGGINSON HIGHWAY, MARIANHILL ROAD, RICHMOND ROAD, GILLITS ROAD, REGINA ROAD, RICHMOND ROAD, OLD MAIN ROAD, ALTERNATIVELY CROMPTON STREET, SHEPSTONE ROAD, BLAZE ROAD, RICHMOND AVENUE, PINESIDE ROAD, ESCOMBE ROAD, OLD MAIN ROAD, RICHMOND ROAD, MARINHILL ROAD TO TERMINAL POINT AT CROSSMOOR STATION, UNIT 11 CHATSWORTH FROM NEW GERMANY TO CHATSWORTH OR FROM PINETOWN HILL STREET BUS RANK TO UNIT 11. CROSSMOOR, CHATSWORTH. BOUTE FIGHT (B) R.K. KHANS HOSPITAL AND UNIT 11 TO PINETOWN INDUSTRIAL AREAS, NEW GERMANY OUTWARDS CROSSMOOR STATION, UNIT 11 CHATSWORTH AND PINETOWN, NEW GERMANY INDUSTRIAL AREAS AND PINETOWN VIA OUTWARDS UNIT 11, CROSSMOOR RAILWAY STATION ALONG ROADS 1124, 935, 1101, 1117, 1118, KLAARWATER ROAD, 1101, UNNAMED ROAD, HIGGINSON HIGHWAY, MARIANHILL ROAD, RICHMOND AVENUE, GILLITTS ROAD, REGINA ROAD, RICHMOND ROAD, OLD MAIN ROAD. AI TERNATIVELY OLD MAIN ROAD, RICHMOND ROAD, GILLITTS ROAD ALTERNATIVELY CROMPTON STREET, SHEPSTONE ROAD, BLAZE ROAD, RICHMOND AVENUE, PINESIDE ROAD, ESCOMBE ROAD, OLD MAIN ROAD, MARIANHILL ROAD TO TERMINAL POINT AT CROSSMOOR STATION, UNIT 11, CHATSWORTH. INWARDS NEW GERMANY TO CHATSWORTH OR PINETOWN TO CHATSWORTH WITH EXTENSIONS OF BOUTE FROM CROSSMOOR BAILWAY STATION, ALONG ROADS 917, 601, 901, 751, 701, 601, 917, R.K.KHAN HOSPITAL AND RETURN ALONG THE SAME ROUTE. SUBJECT TO RESTRICTION THAT ON THE FORWARD JOURNEYS TO PINETOWN NO PASSENGERS TO BE PICKED UP BETWEEN SHALLCROSS GARAGE AND PINETOWN AND ON THE RETURN JOURNEYS NO PASSENGERS BE SET DOWN BETWEEN THE ABOVE-MENTIONED POINTS. MC MOODLEY'S STORE, SHALLCROSS TO JACOBS INDUSTRIAL AREAS: OUTWARDS NEAR M C MOODLEY'S STORE, SHALLCROSS ALONG UNNAMED ROAD INTO ROADS 934, 917, 901, 751, 701, 601, 501, HEADLANDS AVENUE, SILVERGLEN DRIVE, TEMPLE DRIVE, ROAD 302, UNDER THE BRIDGE INTO ROAD 1021, ERICA ROAD, FINCH STREET, SYRINGA AVENUE, 52ND, COLLIER AVENUE, CHATSWORTH MAIN ROAD TO IT'S JUNCTION WITH HIGGINSON HIGHWAY, OVER THE BRIDGE INTO ROADS 201, 257, ROAD 101, IMPALA DRIVE, MERANTI STREET, MOBENI HEIGHTS DRIVE, HIGGINSON HIGHWAY, LEICESTER ROAD, GRIMSBY ROAD, SOUTH COAST ROAD, OVER THE BRIDGE NEAR MEREBANK RAILWAY STATION INTO HIMALAYA, LANSDOWNE ROAD, LERWICK ROAD, CHAMBERLAIN ROAD, JACOBS ROAD, DAYAL ROAD, SIRDAR ROAD, SOUTH COAST ROAD INTO GRIMSBY ROAD, LEICESTER ROAD, INTO HIGGINSON HIGHWAY AND RETURN TO TERMINAL POINT AT M C MOODLEYS GTORE, SHOL COOST, AL ONC DRESCRIPED POLITE AT M C MOODLEYS STORE, SHALLCROSS, ALONG PRESCRIBED ROUTE. ROUTE NINE (B) DEMAT SHALLCROSS TO JACOBS AND CLAIRWOOD INDUSTRIAL AREA: COMMENCING DEMAT, DOLD SHALLCROSS SCHOOL, HIGGINSON HGHWAY, UNNAMED, KLAARWATER ROAD, M C MOODLEY'S STORE, SHALLCROSS, 1101, 1124, 936, 917, 601, 901, 751, 701, 601, HIGGINSON HIGHWAY, GRIMSBY ROAD, SOUTH COAST ROAD. ALTERNATIVELY LEICESTER ROAD, PENDLEBURY ROAD, HIMALAYA ROAD, LANSDOWNE ROAD, LERWICK ROAD, CHAMBERLAIN ROAD, DOVES, COLLINGWOOD, SOUTH COAST ROAD,

transport GAZETTE Department: LGKZNG38-2022-DEC Transport **REGION: ALL** Province of KwaZulu-Natal ALTERNATIVELY CHAMBERLAIN ROAD, MILNER STREET, BALFOUR ROAD, JACOBS, DAYAL ROAD, SIRDAR ROAD, SOUTH COAST ROAD, TO TERMINAL AT DEMAT, ROUTE TEN CHATSWORTH UNIT 7 TO PINETOWN AND NEW GERMANY INDUSTRIAL AREA ALONG ROADS 701, 751, 901, OR 918, 601, 917, 934, 1124, 901, GRANADA STREET, UNNAMED ROAD, HIGGINSON HIGHWAY, MARIANHILL ROAD, ALCHARD ROADS (701, 731, 901, 913, 901, 917, 904, 1124, 901, GHAINADA STREET, UNNA RICHMOND ROAD, GILLITTS ROAD, REGINA ROAD, RICHMOND ROAD, OLD MAIN ROAD. ALTERNATIVELY HILL STREET BUS RANK, OLD MAIN ROAD, RICHMOND, GILLITTS ROAD ALTERNATIVELY CROMPTON STREET, SHEPSTONE ROAD, BLAZE ROAD, RICHMOND AVENUE, PINESIDE ROAD, ESCOMBE ROAD, OLD MAIN ROAD, RICHMOND ROAD, MARIANHILL ROAD TO TERMINAL POINTS AT UNIT 7, ROAD 701, CHATSWORTH. SUBJECT TO THE RESTRICTION THAT ON FORWARD JOURNEYS TO PINETOWN NO PASSENGERS BE PICKED UP OR SET DOWN BETWEEN SHALLCROSS GARAGE AND PINETOWN AND ON THE RETURN JOURNEY NO PASSENGERS BE SET DOWN BETWEEN THE ABOVE-MENTIONED POINTS. ROUTE ELEVEN UNIT 10, CHATSWORTH TO SUDAR SHIRT MANUFACTURERS EMPLOYEES FROM SUDAR SHIRT MANUFACTURERS INNER: FROM THE CORNER OF ROADS 1012 AND 1009 OUTER: SUDAR SHIRT MANUFACTURERS, MOBENI OUTWARDS FROM THE CORNER OF ROADS 1012 AND 1009, ALONG ROADS 1009, 1020, 301, 257, 101, IMPALA DRIVE, MERANTI STREET, MOBENI HEIGHTS DRIVE, HIGGINSON HIGHWAY, GRIMSBY ROAD, LEICESTER ROAD, KENYON HOWDEN ROAD, SOUTH COAST ROAD TO SUDAR SHIRT MANUFACTURERS, MOBENI INWARDS SUDAR SHIRT MANUFACTURERS, MOBENI, SOUTH COAST ROAD, KENYON HOWDEN TO TERMINAL POINT AT UNIT 10, CHATSWORTH, ROUTE TWELVE M C MOODLEY'S STORES, SHALLCROSS TO SUDAR SHIRT MANUFACTURERS: EMPLOYEES FROM SUDER SHIRT MANUFACTURERS. OUTWARDS M C MOODLEY'S STORE, SHALLCROSS, UNNAMED INTO ROADS 934, 917, ACROSS HIGGINSON HIGHWAY TO ROADS 601, 901, 751, 701, 601, 502, 501,336, SLIPWAY, HIGGINSON HIGHWAY, GRIMSBY ROAD, SOUTH COAST ROAD TO SUDAR SHIRT MANUFACTURERS, MOBENI. INWARDS SUDAR SHIRT MANUFACTURERS, MOBENI, SOUTH COAST ROAD, GRIMSBY ROAD, TO TERMINAL POINT AT M C MOODLEY'S STORE, SHALLCROSS. ROUTE THIRTEEN UNIT 10, CHATSWORTH TO JACOBS AND CLAIRWOOD INDUSTRIAL AREA: OUTER: CHATSWORTH UNIT 10 OUTWARDS FROM CORNER ROAD 1021, ALONG ROAD 1021, INTO ROAD 1020, THEN INTO ROAD 1009, INTO 54TH AVENUE, INTO COLLIER AVENUE, INTO CHATSWORTH OLD MAIN ROAD, INTO SLIPWAY, INTO HIGGINSON HIGHWAY TO GRIMSBY ROAD. ALTERNATIVELY LEICESTER ROAD, OVER THE BRIDGE INTO HIMALAYA ROAD, THEN INTO LANSDOWNE ROAD, LERWICK ROAD, CHAMBERLAIN ROAD, MILNER STREET, BALFOUR ROAD, JACOBS, DAYAL ROAD, SIRDAR ROAD, SOUTH COAST ROAD, GRIMSBY ROAD, HIGGINSON HIGHWAY TO TERMINAL POINTS. INWARDS ALONG SOUTH COAST ROAD, GRIMSBY ROAD, HIGGINSON HIGHWAY, THENCE VIA OUTWARDS TO TERMINAL POINT AT ROAD 1021 AND ROAD 301 CORNER, CHATSWORTH. ROUTE FOURTEEN UNIT 9 CHATSWORTH TO NATAL UNDERWEAR, JACOBS EMPLOYEES FROM NATAL UNDERWEAR INWARDS FROM CROSSMOOR STATION, ROAD 917, TO HIGGINSON HIGHWAY, ACROSS HIGGINSON HIGHWAY TO 601, THEN ALONG ROAD 601, TO ROAD 901, ALONG ROAD 901 TO ROAD 751, ALONG ROAD 751 TO ROAD 701, ALONG ROAD 701 TO ROAD 601, TO ROAD 502, ALONG ROAD 502, INTO ROAD 601, ALONG ROAD 601 TO ROAD 336, ALONG ROAD 336 TO SLIPWAY TO HIGGINSON HIGHWAY, GRIMSBY ROAD, SOUTH COAST ROAD AI TERNATIVELY LEICESTER ROAD, HIMALAYA ROAD, LERWICK ROAD, CHAMBERLAIN ROAD, HIME STREET, LAWLEY STREET TO NATAL UNDERWEAR. OUTWARDS NATAL UNDERWEAR, LAWLEY STREET, HIME STREET, CHAMBERLAIN ROAD TO TEMINUS AT ROAD 917 CROSSMOOR STATION. NOTE FIFTEEN UNIT 3 CHATSWORTH TO NATAL UNDERWEAR, JACOBS EMPLOYEES FROM NATAL UNDERWEAR. NWARDS INWARDS FROM ROAD 301 AND ROAD 1021 CORNER, ALONG ROAD 301 TO ROAD 302, INTO ROAD 201, INTO ROAD 101, ALONG ROAD 101 TO HIGGINSON HIGHWAY, GRIMSBY ROAD, SOUTH COAST ROAD ALTERNATIVELY LEICESTER ROAD, HIMALAYA ROAD, LERWICK ROAD, CHAMBERLAIN ROAD, HIME STREET, LAWLEY STREET, NATAL UNDERWEAR, JACOBS. OUTWARDS NATAL UNDERWEAR, LAWLEY STREET, HIME STREET, CHAMBERLAIN ROAD TO TERMINAL POINT AT ROADS 301 AND ROAD 1021. ROUTE SIXTEEN (A) SHALLCROSS TO ROYAL PLASTICS AND POLLY WORKS GOPAGS STORE, SHALLCROSS KLAARWATER ROAD, GRANADA STREET, TURN INTO ROADS 1101, 917 ALTERNATIVELY ROADS 1124, 936, 917, TO ROADS 601, 901, 751, 701, 601, 502, 601, 336, SLIPWAY, HIGGINSON HIGHWAY, GRIMSBY ROAD, SOUTH COAST ROAD, ALTERNATIVE LEICESTER ROAD, PENDLEBURY ROAD, HIMALAYA ROAD, LANSDOWNE ROAD, LERWICK ROAD, CHAMBERLAIN ROAD, MILNER STREET, BALFOUR ROAD, TO JACOBS ROAD, TEAKWOOD ROAD, ROYAL PLASTICS AND POLLY WORKS. LTERNATIVEL ALTERNATIVELY TEAKWOOD ROAD, JACOBS ROAD, BALFOUR ROAD, MILNER STREET, SOUTH COAST ROAD, GRIMSBY ROAD TO TERMINAL POINT AT GOPAGS STORE, SHALLCROSS. SUBJECT TO RESTRICIONS THAT NO INTERMEDIATE PASSENGERS TO BE PICKED UP OR SET DOWN ON THE EAST OF SOUTH COAST ROAD, WHEN ON FORWARD AND RETURN JOURNEYS TO ROYAL PLASTIC AND POLLY WORKS. ROUTE SIXTEEN (B) UNIT 10 CHATSWORTH TO ROYAL PLASTICS AND POLLY WORKS FROM ROADS 1009 AND 1012 CORNER, ALONG ROAD 1009 TO ROADS 1021, 1020, 301, 302, 201, 257, 101, HIGGINSON HIGHWAY, GRIMSBY ROAD, SOUTH COAST ROAD ALTERNATIVELY LEICESTER ROAD, PENDLEBURY ROAD, HIMALAYA ROAD, LANSDOWNE ROAD, LERWICK ROAD, CHAMBERLAIN ROAD, MILNER STREET, BALFOUR



transport GAZETTE Department: LGKZNG38-2022-DEC Transport **REGION: ALL** Province of KwaZulu-Natal BRUNING PLACE, HUTCHINSON STREET, BLUFF ROAD, SOUTH COAST ROAD, GRIMSBY ROAD, HIGGINSON HIGHWAY, SHALLCROSS, GOPAG'S STREET ROUTE TWENTY-FOUR (A) UNIT 3. CHATSWORTH TO VICTORIA STREET BUS RANK OUTWARDS FROM VICTORIA STREET BUS RANK, ALONG VICTORIA STREET TO IT'S JUNCTION WITH WARWICK AVENUE, ALONG WARWICK AVENUE TO IT'S JUNCTION WITH BEREA ROAD, ALONG BEREA ROAD TO IT'S JUNCTION WITH GALE STREET, ALONG GALE STREET TOIT'S JUNCTION WITH UMBILO ROAD, ALONG UMBILO ROAD TO IT'S JUNCTION WITH SARNIA ROAD, ALONG SARNIA ROAD TO IT'S JUNCTION WITH EDWIN SWALES V C DRIVE, ALONG EDWIN SWALES V C DRIVE TO IT'S JUNCTION WITH SOUTH COAST ROAD, ALONG SOUTH COAST ROAD TO IT'S JUNCTION WITH GRIMSBY ROAD, ALONG GRIMSBY ROAD TO IT'S JUNCTION WITH HIGGINSON HIGHWAY, ALONG HIGGINSON HIGHWAY TO IT'S JUNCTION WITH ROAD 301 TO OUTER TERMINAL POINT ALTERNATIVELY FROM VICTORIA STREET BUS RANK, ALONG VICTORIA STREET TO ITS JUNCTION WITH WARWICK AVENUE, ALONG WARWICK AVENUE TO ITS JUNCTION WITH SMITH STREET, ACROSS SMITH STREET TO ITS JUNCTION WITH SYDNEY ROAD, ALONG SYDNEY ROAD TO ITS JUNCTION WITH CONGELLE ROAD, ALONG CONGELLE ROAD TO ITS JUNCTION WITH UMBILO ROAD, ALONG THENCE THE ROUTE HEREIN PRESCRIBED TO THE OUTER TERMINAL POINT. ROUTE TWENTY-FOUR (B) FROM THE OUTER TERMINAL POINT ALONG 301 TO ITS JUNCTION WITH HIGGINSON HIGHWAY, ALONG HIGGINSON HIGHWAY TO ITS JUNCTION WITH GRIMSBY ROAD, ALONG GRIMSBY ROAD TO ITS JUNCTION WITH SOUTH COAST ROAD, ALONG SOUTH COAST ROAD TO ITS JUNCTION WITH EDWIN SWALES V C DRIVE, ALONG EDWIN SWALES V C DRIVE TO ITS JUNCTION WITH SARNIA ROAD, ALONG SARNIA ROAD TO ITS JUNCTION WITH UMBILO, ALONG UMBILO TO ITS JUNCTION WITH GALE STREET, ALONG GALE STREET TO ITS JUNCTION WITH BEREA ROAD, ALONG BEREA ROAD TO ITS JUNCTION WITH WARWICK AVENUE, ALONG WARWICK AVENUE TO ITS JUNCTION WITH VICTORIA STREET, ALONG VICTORIA STREET TO THE VICTORIA STREET BUS RANK. ALTERNATIVELY ALTERNATIVELY FROM OUTER TERMINAL POINT CONCERNED ALONG THE ROUTE PRESCRIBED ABOVE TO UMBILO ROAD AT ITS JUNCTION WITH CONGELLA ROAD, ALONG CONGELLA ROAD TO ITS JUNCTION WITH SYDNEY ROAD, ALONG SYDNEY ROAD TO ITS JUNCTION WITH SMITH STREET, ACROSS SMITH STREET TO ITS JUNCTION WITH WARWICK AVENUE, ALONG WARWICK AVENUE TO ITS JUNCTION WITH VICTORIA STREET, ALONG VICTORIA STREET TO THE VICTORIA STREET BUS RANK. SUBJECT TO RESTRICTION THAT ON JOURNEYS TO CHATSWORTH NO PASSENGERS TO BE SET DOWN UNTIL THE JUNCTION OF ROAD 201 (CHATSWORTH) AND HIGGINSON HIGH VISION OF THE STORE IS TO BE SET DOWN OWNER THE STORE OF THE STORE TO BE SET DOWN OWNER THE STORE TO BE DE HIGHWAY IS REACHED AND THAT ON JOURNEYS FROM CHATSWORTH NO PASSENGERS BE PICKED UP AFTER PASSING THE JUNTION, AND THAT THE SERVICES ARE TO BE PER COMMUNAL TIME TABLE. ROUTE TWENTY-FIVE BURLINTON HEIGHTS TO JACOBS AND CLAIRWOOD INDUSTRIAL AREA OUTWARDS FROM CORNER OF HENLY AND MIDMAR ROADS, ALONG HENLY ROAD, BURLINGTON DRIVE INTO BURLINGTON ROAD, ALONG BURLINGTON ROAD, INTO SHALLCROSS ROAD, INT HIMALAYA DRVE, INTO KLAARWATER ROAD, INTO GRANADA STREET, INTO ROADS 1101, 1124, 935 ALTERNATIVELY ROADS 1101, 1124, 934, 917, CROSSMOOR STATION, ROADS 601, 901, 751, 701, 601, INTO HIGGINSON HIGHWAY, GRIMSBY ROAD, SOUTH COAST ROAD ALTERNATIVELY LEICESTER ROAD, OVER THE BRIDGE INTO HIMALAYA ROAD, LANSDOWNE ROAD, CHAMBERLAIN, MILNER STREET, BALFOUR ROAD, JACOBS ROAD, DAYAL ROAD, SIRDAR ROAD, SOUTH COAST ROAD, GRIMSBY ROAD, HIGGINSON HIGHWAY TO TEMINAL POINTS. INWARDS ALONG SOUTH COAST ROAD, GRIMSBY ROAD, HIGGINSON HIGHWAY, THENCE VIA TERMINAL POINTS IN BURLINGTON DRIVE AT ROADS MIDMAR AND HENLEY. ROUTE TWENTY-SIX GOPAG'S STORE, SHALLCROSS TO DURBAN - WESTVILLE UNIVERSITY OUTWARDS FROM GOPAG'S STORE, SHALLCROSS INTO HIMALAYA DRIVE, INTO KLAARWATER ROAD, INTO GRANADA STREET, TURN INTO ROAD 1101, 917. ALTERNATIVELY ALTERNATIVELY ROADS 1124, 936, 917, TO ROADS 601, 901, 751, 601, 502, 501, INTO ROAD 601, INTO ROAD 336, INTO ROADS 301, 302, 201, 257, 101, INTO IMPALA DRIVE, INTO MERANTI STREET, INTO MOBENI HEIGHTS DRIVE, TURN LEFT INTO HIGGINSON HIGHWAY, ALONG HIGGINSON HIGHWAY, TURN RIGHT INTO ROAD 1020, ALONG ROAD 1020 INTO ERICA ROAD, INTO CARRICK ROAD, STELLE ROAD, SARNIA ROAD, ST IVES INTO WAKESLEIGH ROAD, BELLAIR ROAD, INTO JANSMUTS HIGHWAY, INTO N3 TO DURBAN WESTVILLE UNIVERSITY. INWARDS DURBAN - WESTVILLE UNIVERSITY TO GOPAG'S STORE VIA ABOVE SUBJECT TO RESTRICTION SUBJECT TO RESTRICTION THAT ON TRIPS TO DURBAN – WESTVILLE UNIVERSITY NO PASSENGERS BE PICKED UP AFTER THE INTERSECTION OF BELLAIR ROAD, JAN SMUTS HIGHWAY AND ON TRIPS FROM DURBAN – WESTVILLE UNIVERSITY NO PASSENGERS BE SET DOWN UNTIL INTERSECTION OF BELLAIR ROAD, JAN SMUTS HIGHWAY. SCALE OF CHARGES GOPAG'S STORE TO UNIVERSITY – R0.30C SINGLE SEASONS: GOPAG'S STORE TO UNIVERSITY - R10.00 PER MONTH. ROUTE TWENTY-SEVEN OBGANISED PARTIES CONVEYANCE OF PERSONS WHO HAVE ORGANISED THEMSELVES INTO A GROUP AND THEIR PERSONAL EFFECTS; FROM CHATSWORTH TOWNSHIP TO POINTS WITHIN AN AREA WITH A RADIUS OF 240 (TWO HUNDRED AND FORTY) KILOMETRES FROM CHATSWORTH TOWNSHIP TO POINTS WITHIN AN AREA WITH A HADIUS OF 240 (TWO HUNDRED AND FORTY) RILOMETRES FROM CHATSWORTH TOWNSHIP AND RETURN. SUBJECT TO THE EXPLICIT CONDITION THAT THE CONVEYANCE OF SUCH A GROUP OF PERSONS MAY ONLY BE UNDERTAKEN IF THE SAME GROUP UNDERTAKE THE FORWARD AND RETURN JOURNEY AS A PARTY FOR THE EXCLUSIVE MUTUAL PURPOSE TO ATTEND ONE OR MORE OF THE FOLLOWING OCCASIONS: (I) A WEDDING; (II) A FUNERAL; (III) A RELIGIOUS GATHERING: (V) A SPORTS MEETING EITHER AS COMPETITORS OR AS SPECTATORS; (V) A PICNIC OR ANY OTHER SIMILAR FORM OF ORGANISED AMUSEMENTS OR RECREATION THE FOLLOWING CONDITIONS ARE APPLICABLE TO THIS PERMIT, (A) THE HOLDER OF THIS PERMIT OR HIS EMPLOYEES, SHALL UPON PAYMENT OF THE FARE PRESCRIBED BY THIS PERMIT, FORTHWITH ISSUE A TICKET REFLECTING THE AMOUNT PAID. (B) THE HOLDER OF THIS PERMIT SHALL NOT, WHETHER BY AGREEMENT, HIRE PURCHASE AGREEMENT OR ANY OTHER MANNER ALLOW ANY OTHER PERSON TO UNDERTAKE TRANSPORT ON AUTHORITY GRANTED BY THIS PERMIT, NOR SHALL HE ALLOW ANY OTHER PERSONS TO HAVE CONTROL OVER THE PERMIT IN ANYWAY WHATSOEVER. ROUTE TWENTY-EIGHT BURLINGTON HEIGHTS TO CROSSMOOR STATION, CHATSWORTH TO RAJMAHAL HOTEL, MONDI – MEREBANK WITH INTERCHANGEABILITY PASSENGERS AND THEIR PERSONAL EFFECTS PASSENGERS AND THEIRT ENGINEEET EXTO OUTWARDS FROM THE CORNER OF HENLY AND MIDMAR ROADS, ALONG HENLY ROAD INTO BURLINGTON DRIVE, INTO BURLINGTON ROAD, ALONG BURLINGTON



transport

Department: Transport Province of KwaZulu-Natal

GAZETTE LGKZNG38-2022-DEC

REGION: ALL

ROAD, INTO SHALLCROSS ROAD, INTO HIMALAYA DRIVE, INTO GRANADA STREET, INTO ROADS 1101, 1124, 935 AI TERNATIVELY

ROADS 1101, 1124, 934, 917, CROSSMOOR STATION, UNIT 9, CHATSWORTH ALONG ROAD 917, ACROSS HIGGINSON HIGHWAY, INTO ROADS 601, 901, 751, 701, 601, 502, 501, THEN INTO ROADS 601, 336, R.K. KHAN HOSPITAL, CHATSGLEN STATION, INTO ROAD 336, ALONG ROAD 336, INTO C2, C3, C4. ALTERNATIVELY

ROAD C4, ALONG ROAD C4, INTO ROAD C7 ALTERNATIVELY

AL LEHNA ITVELY ROAD C4, INTO ROAD C5, INTO ROAD C7, ALONG ROAD C7, INTO ROAD 336, THEN INTO ROAD 301, WESTCLIFFE STATION, ACROSS HIGGINSON HIGHWAY INTO ROAD 1020, ALONG ROAD 1020, INTO ROAD 1009, ALONG ROAD 1009 (CHILDRENS CLINIC AND CITY TREAUSURER'S OFFICE), THEN TURN BACK AT ROAD 1012, THEN INTO 1009, INTO ROAD 1020, ACROSS HIGGINSON HIGHWAY INTO ROAD 301, TO BAYVIEW STATION, ALONG ROAD 301 INTO ROAD 302, INTO ROAD 201, INTO ROAD 57, 1010 ALONG ROAD 101 TO HAVENSIDE STATION, INTO IMPALA DRIVE, THEN INTO MERANTI STREET, MOBENI HEIGHTS DRIVE, THEN INTO HIGGINSON HIGHWAY, GRIMSBY ROAD, SOUTH COAST ROAD, MEREBANK RAILWAY STATION. ALTERNATIVELY

LEICESTER BOAD, PENDLEBURY BOAD, OVER THE BRIDGE INTO HIMALAYA BOAD, INTO DHARWAR BOAD, BIKANER BOAD, BADULLA BOAD, ALTERNATIVELY MONDI, RAJMAHAL ROAD TO TERMINAL POINT NEAR RAJMAHAL HOTEL

FROM VARIOUS BUS TERMINAL TO THEIR RESPECTIVE STATIONS AND RETURN AS AND WHEN REQUIRED IN CONJUNCTION WITH RAIL SERVICE. INWARDS

LONG RAJMAHAL ROAD, THEN VIA OUTWARDS ROUTE TO TERMINAL POINT INTO BURLINGTON DRIVE AT HENLY AND MIDMAR ROADS ALONG RAJMARAL ROAD, THEN VIA OUTWARDS HOUTE TO TERMINAL POINT INTO BURLINGTON DRIVE AT HENLY AND MIDMAR HOADS. RAJMARAL HOTEL TO MEREBANK STATION, UNIT 3B TERMINUS TO CHATSGLEN STATION, MOBENI HEIGHTS TO MEREBANK STATION, UNIT 10 TO WESTCLIFFE STATION, MOBENI HEIGHTS TO HAVENSIDE STATION, UNIT 5A TERMINUS TO CHATSGLEN STATION, UNIT 1 TERMINUS TO HAVENSIDE STATION, UNIT 5A TERMINUS TO CHATSGLEN STATION, UNIT 1 TERMINUS TO BAYVIEW STATION, UNIT 5B TERMINUS TO CHATSGLEN STATION, UNIT 2 TERMINUS TO BAYVIEW STATION, UNIT 5B TERMINUS TO CROSSMOOR STATION, UNIT 2 TERMINUS TO WESTCLIFFE STATION, UNIT 6\79 TERMINUS TO CROSSMOOR STATION, UNIT 3A TERMINUS TO WESTCLIFFE STATION, UNIT 11 TO CROSSMOOR STATION, UNIT 3B TERMINUS TO WESTCLIFFE STATION, SHALLCROSS TERMINUS TO STATION, BURLINGTON HEIGHTS TERMINUS TO CROSSMOOR STATION, UNIT 3B TERMINUS TO WESTCLIFFE ROUTE TWENTY-NINE

PASSENGERS AND THEIR PERSONAL EFFECTS CHATSWORTH UNIT 10 TO DURBAN- WESTVILLE UNIVERSITY

OUTWARDS

FROM ROAD 1021 INTO ROAD 1020, ALONG ROAD 1020 INTO ROADS 301, 302, 201, HIGGINSON HIGHWAY

ALTERNATIVELY

ROADS 2012, 257, 101, HIGGINSON HIGHWAY ALTERNATIVELY ROAD 101, IMPALA DRIVE, INTO HIGGINSON HIGHWAY, INTO N2, ALONG N2 INTO N3 TO JAN SMUTS HIGHWAY TO DURBAN – WESTVILLE UNIVERSITY INWARDS

DURBAN WESTVILLE UNIVERSITY TO ROAD 1021 VIA THE ABOVE ROUTES WITHIN THE RESTRICTION THAT: ON TRIPS TO WESTVILLE UNIVERSITY NO PASSENGERS BE PICKED UP AFTER THE INTERSECTION OF N2 AND HIGGINSON HIGHWAY AND ON TRIPS FROM WESTVILLE UNIVERSITY, NO PASSENGERS BE SET DOWN BEFORE THE INTERSECTION OF N2 AND HIGGINSON HIGHWAY

ROUTE THIRTY

PASSENGERS AND THEIR PERSONAL EFFECTS

MONDI PAPER COMPANY MEREBANK TO DURBAN-WESTVILLE UNIVERSITY WITH INTERCHANGEABILITY

MONDI FALEN COMPANY MEREDANK TO DORDAN-WESTVILLE UNIVERSITY WITH INTERCHANGEABILITY OUTWARDS FROM MONDI PAPER MILLS, TRAVENSCORE DRIVE, INTO BADULLA DRIVE, INTO BIKANER, INTO DHARWA ROAD, HIMALAYA ROAD, OVER THE BRIDGE INTO PENDLEBURY ROAD, LEICESTER ROAD ALTERNATIVELY

SOUTH COAST ROAD, GRIMSBY ROAD, HIGGINSON HIGHWAY INTO N2, ALONG N2 INTO SLIPWA, INTO N3, INTO JAN SMUTS HIGHWAY TO DURBAN -WESTVILLE UNIVERSITY

INWARDS IDURBAN WESTVILLE UNIVERSITY TO MONDI PAPER MILLS VIA THE ABOVE ROUTE.

BOUTE THIRTY-ONE

TERMINAL POINTS INNER: VICTORIA STREET BUS RANK, ALTERNATIVELY TERMINAL POINT, SYDNEY ROAD BUS RANK LOADING BAY

OUTER: HIGH TENSION OVERHEAD POWER LINES IN ROAD 301, CHATSWORTH NEAR JUNCTION OF ROADS 301 AND 326.

PASSENGERS AND THEIR PERSONAL EFFECTS OUTWARDS

FROM VICTORIA STREET BUS RANK ALONG VICTORIA STREET TO ITS JUNCTION WITH WARWICK AVENUE, ALONG WARWICK AVENUE TO ITS JUNCTION WITH BEREA ROAD, ALONG BEREA ROAD TO ITS JUNCTION WITH GALE STREET, ALONG GALE STREET TO ITS JUNCTION WITH UMBILO ROAD, ALONG UMBILO ROAD TO ITS JUNCTION WITH SARNIA ROAD, ALONG SARNIA ROAD TO ITS JUNCTION WITH EDWIN SWALES V C DRIVE, ALONG EDWIN SWALES V C DRIVE TO ITS JUNCTION WITH SOUTH COAST ROAD, ALONG SOUTH COAST ROAD TO ITS JUNCTION WITH GRIMSBY ROAD, ALONG GRIMSBY ROAD TO ITS JUNCTION WITH HIGGINSON HIGHWAY, ALONG HIGGINSON HIGHWAY TO ITS JUNCTION WITH ROAD 301, ALONG ROAD 301, TO THE OUTER TERMINAL POINT.

301, TO THE OUTER TERMINAL POINT. ALTERNATIVELY FROM VICTORIA STREET BUS RANK, ALONG VICTORIA STREET TO ITS JUNCTION WITH WARWICK AVENUE, ALONG WARWICK AVENUE TO ITS JUNCTION WITH SMITH STREET, ACROSS SMITH STREET TO ITS JUNCTION WITH SYDNEY ROAD ALONG SYDNEY ROAD, TO ITS JUNCTION WITH CONGELLA ROAD, ALONG CONGELLA ROAD TO ITS JUNCTION WITH UMBILO ROAD, ALONG UMBILO ROAD, THENCE ALONG THE ROUTE HEREIN BEFORE PRESCRIBED TO THE OUTER TERMINAL INWARDS

FROM THE OUTER TERMINAL POINT ALONG ROAD 301 TO ITS JUNCTION WITH HIGGINSON HIGHWAY, ALONG HIGGINSON HIGHWAY TO ITS JUNCTION FROM THE OUTER TERMINAL POINT ALONG ROAD 301 TO TIS JUNCTION WITH HIGGINSON HIGHWAY, ALONG HIGGINSON HIGHWAY TO TIS JUNCTION WITH GUINT GUINT SOLD ALONG SOUTH COAST ROAD ALONG GRIMSBY ROAD TO ITS JUNCTION WITH SOUTH COAST ROAD, ALONG SOUTH COAST ROAD TO ITS JUNCTION WITH GUINT SOUTH COAST ROAD, ALONG SOUTH COAST ROAD TO ITS JUNCTION WITH GUINT SOUTH COAST ROAD, ALONG SOUTH COAST ROAD TO ITS JUNCTION WITH GALE STREET, ALONG GALE STREET TO ITS JUNCTION WITH BEREA ROAD, ALONG BEREA ROAD TO ITS JUNCTION WITH GALE STREET, ALONG GALE STREET TO ITS JUNCTION WITH BEREA ROAD, ALONG BEREA ROAD TO ITS JUNCTION WITH GALE STREET, ALONG GALE STREET TO ITS JUNCTION WITH BEREA ROAD, ALONG BEREA ROAD TO ITS JUNCTION WITH GALE STREET, ALONG WARWICK AVENUE TO ITS JUNCTION WITH VICTORIA STREET, ALONG VICTORIA STREET TO ITS JUNCTION WITH VICTORIA STREET, ALONG VICTORIA STREET TO ITS JUNCTION WITH VICTORIA STREET, ALONG VICTORIA STREET TO ITS JUNCTION WITH VICTORIA STREET, ALONG VICTORIA STREET TO ITS JUNCTION WITH VICTORIA STREET, ALONG VICTORIA STREET TO ITS JUNCTION WITH VICTORIA STREET, ALONG VICTORIA STREET TO VICTORIA STREET BUS RANK.

ALTERNATIVELY

FROM OUTER TERMINAL POINT CONCERNED ALONG THE ROUTE PRESCRIBED ABOVE TO UMBILO ROAD AT ITS JUNCTION WITH CONGELLA ROAD, ALONG CONGELLA ROAD TO ITS JUNCTION WITH SYDNEY ROAD, ALONG SYDNEY ROAD TO ITS JUNCTION WITH SMITH STREET, ACROSS SMITH STREET TO ITS JUNCTION WITH WARWICK AVENUE, ALONG WAMICK AVENUE TO ITS JUNCTION WITH VICTORIA STREET, ALONG VICTORIA STREET TO THE DATABASE OF DATABAS TO THE VICTORIA STREET BUS RANK. SUBJECT TO RESTRICTION

ISUBJECT TO RESTRICTION THAT ON THE JOURNEYS TO CHATSWORTH NO PASSENGERS BE SET DOWN UNTIL THE JUNCTION OF ROAD 201, CHATSWORTH AND HIGGINSON HIGHWAY IS REACHED AND THAT ON JOURNEYS FROM CHATSWORTH NO PASSENGERS BE PICKED UP AFTER PASSING THIS JUNCTION. THAT THE SERVICES ARE TO BE PER COMMUNAL TIME TABLE; POSITIONS TO BE ROTATED ON A WEEKLY BALLOT, AND BUS RANK AT CHATSWORTH AND VICTORIA STREET BE IN CHARGE OF RANK MANAGERS TO BE APPOINTED ON MUTUAL AGREEMENT BETWEEN BUS OPERATORS CONCERNED, RELATIVE AUTHORITY SUBJECT TO REVIEW BY THIS BOARD AT ANY TIME. ROUTE FORTY-SIX

FROM NEW PROCESS PLANT FOR NATIONAL CO-OPERATIVE DAIRIES LTD, NORTHDENE TO HARDEN AVENUE, SEAVIEW INDUSTRIAL AREA. OUTWARDS

FROM NEW PROCESS PLANT FOR NATIONAL CO-OPERATIVE DAIRIES LTD, AT SCHOOL LANE ACCESS ROAD, INTO OLD RICHMOND ROAD, ALONG OLD RICHMOND ROAD, TURN LEFT INTO MR 455, ALONG MR455 TURN LEFT INTO KLAARWATER ROAD, ALONG KLAARWATER ROAD, TURN RIGHT INTO GRANADA STREET, ALONG GRANADA STREET, TURN LEFT INTO CROSSMOOR DRIVE, ALONG CROSSMOOR DRIVE, TURN RIGHT INTO HIGH



transport

Department: Transport Province of KwaZulu-Natal

GAZETTE LGKZNG38-2022-DEC

REGION: ALL

TERRACE, ALONG HIGH TERRACE, TURN LEFT INTO MOORCROSS DRIVE, ALONG MOORCROSS DRIVE, INTO ARENA PARK DRIVE, ALONG ARENA PARK DRIVE, TURN RIGHT INTO CHATSWORTH CIRCLE, ALONG CHATSWORTH CIRCLE, TURN RIGHT INTO ROAD 337, ALONG ROAD 337 INTO OUTER RING THEN LEFT INTO HIGGINSON HIGHWAY, ALONG HIGGINSON HIGHWAY, INTO GRIMSBY ROAD, ALONG GRIMSBY ROAD, TURN LEFT INTO SOUTH COAST ROAD, ALONG SOUTH COAST ROAD, TURN LEFT INTO TRENT ROAD, ALONG TRENT ROAD, INTO MARAJH ROAD, (CLAIRWOOD RAILWAY STATION) ALONG MARAJH ROAD, TURN LEFT INTO SEAWARD ROAD, ALONG SEAWARD ROAD, INTO MARAJH ROAD, ALONG UMHLATUZANA ROAD, ALONG SEAWARD, INTO UMHLATUZANA ROAD, ALONG UMHLATUZANA ROAD, TURN LEFT INTO MOWAT ROAD, ALONG MOWAT ROAD, TURN LEFT INTO HARDEN AVENUE, SEAVIEW, INDUSTRIAL AREA, TERMINAL POINT. SUBJECT TO RESTRICTION

THAT NO PASSENGERS BE PICKED UP OR SET DOWN ON SOUTH COAST ROAD.

INWARDS FROM HARDEN AVENUE, SEAVIEW, INDUSTRIAL AREA, ALONG HARDEN AVENUE, TURN RIGHT INTO MOWAT ROAD, ALONG MOWAT ROAD, TURN RIGHT INTO UMHLATUZANA ROAD, ALONG UMHLATUZANA ROAD, INTO SEAWARD ROAD, ALONG SEAWARD ROAD, TURN RIGHT INTO MARAJH ROAD (CLAIRWOOD RAILWAY STATION), THEN INTO TRENT ROAD, ALONG TRENT ROAD, TURN RIGHT INTO SOUTH COAST ROAD, ALONG SOUTH COAST ROAD, TURN RIGHT INTO GRIMSBY ROAD, ALONG GRIMSBY ROAD, INTO HIGGINSON HIGHWAY, ALONG HIGHWAY, TURN LEFT INTO SLIPWAY, ALONG SLIPWAY, TURN LEFT INTO ROAD 337, ALONG ROAD 337, TURN LEFT INTO CHATSWORTH CIRCLE, ALONG CHATSWORTH CIRCLE, TURN LEFT INTO ARENA PARK DRIVE, ALONG ARENA PARK DRIVE, INTO MORCROSS DRIVE, ALONG MOCRCROSS DRIVE, TURN RIGHT INTO GRIANDA STREET, ALONG GRANADA STREET, TURN IEFT INTO CLARWATER ROAD, ALONG KLAARWATER ROAD, TURN RIGHT INTO MR455, ALONG MR455, TURN RIGHT INTO OLD RICHMOND ROAD, ALONG OLD RICHMOND ROAD, TO ACCESS ROAD AT SCHOOL LANE, NORTHDENE, NEW PROCESS PLANT NATIONAL, CO-OPERATIVE DAIRIES TERMINAL POINT. OPERATIVE DAIRIES TERMINAL POINT.

SUBJECT TO RESTRICTION THAT NO PASSENGERS BE PICKED UP OR SET DOWN ON SOUTH COAST ROAD ROUTE FORTY-SEVEN

FROM INTERSECTION MIDMAR AND HENLY ROADS, BURLINGTON HEIGHTS TO HARDEN AVENUE, SEAVIEW, INDUSTRIAL AREA OUTWARDS

FROM THE CORNER OF MIDMAR ROAD AND HENLY ROAD PROCEED ALONG HENLY ROAD TURN LEFT INTO BURLINGTON DRIVE, ALONG BURLINGTON FROM THE CORNER OF MIDMAR ROAD AND HENLY ROAD PROCEED ALONG HENLY ROAD TURN LEFT INTO BURLINGTON DRIVE, ALONG BURLINGTON DRIVE, TURN RIGHT INTO SHALLCROSS ROAD, ALONG SHALLCROSS ROAD, TURN LEFT INTO KLAARWATER ROAD, ALONG KLAARWATER ROAD, TURN LEFT INTO GRANADA STREET, ALONG GRANADA STREET, TURN LEFT INTO CROSSMOOR DRIVE, ALONG CROSSMOOR DRIVE, TURN RIGHT INTO HIGH TERRACE, ALONG HIGH TERRACE TURN LEFT INTO MOORCROSS DRIVE, ALONG MOORCROSS DRIVE, INTO ARENA PARK DRIVE, ALONG ARENA PARK DRIVE, TURN RIGHT INTO MOORTON DRIVE, ALONG MOORCROSS DRIVE, ALONG ARENA PARK DRIVE, ALONG WEBEDACHT ROAD, TURN LEFT INTO ROAD 701, ALONG ROAD 701, TURN RIGHT INTO ARENA PARK DRIVE, ALONG ARENA PARK DRIVE, TURN RIGHT INTO MONTDENE DRIVE ALONG MONTDENE DRIVE, TURN LEFT INTO CROFTDENE DRIVE, ALONG ARENA PARK DRIVE, TURN RIGHT INTO MONTDENE DRIVE ALONG MONTDENE DRIVE, TURN LEFT INTO CROFTDENE DRIVE, ALONG CROFTDENE DRIVE, TURN RIGHT INTO ARENA PARK DRIVE, ALONG ARENA PARK DRIVE, TURN RIGHT INTO CHATSWORTH CIRCLE (R.K. KHAN HOSPITAL) PROCEED ALONG CHATSWORTH CIRCLE, TURN RIGHT INTO FLORENCE NIGHTINGALE DRIVE, ALONG FLORENCE NIGHTINGALE DRIVE, TURN INTO WESTCLIFF DRIVE, ALONG WESTCLIFF DRIVE, INTO PELICAN DRIVE, ALONG PELICAN DRIVE TURN RIGHT INTO HAVENSIDE DRIVE, ALONG HAVENSIDE DRIVE, ALONG GHATSWORTH CIRCLE, TURN RIGHT INTO CHATE ALONG MPALA DRIVE, TURN FRET, ALONG FLORENCE TURN RIGHT INTO HAVENSIDE DRIVE, ALONG HAVENSIDE DRIVE, ALONG HERANTI TO THAPALA DRIVE, INTO PELICAN DRIVE, ALONG PELICAN DRIVE TURN RIGHT INTO HAVENSIDE DRIVE, ALONG HAVENSIDE DRIVE, TURN MORENI HEIGHTS DRIVE, TURN RIGHT INTO CHATE TURN RIGHT INTO HAVENSIDE DRIVE, ALONG HAVENSIDE DRIVE, TURN BARENT ALONG MERANTI STREET, INTO MORENI HEIGHTS DRIVE, ALONG BORENI HEIGHTS DRIVE, TURN KET TURVE, MILONG MORAL DRIVE, NTO MERANTI STREET, ALONG MERANTI STREET, INTO MORENI HEIGHTS DRIVE, ALONG BORENI HEIGHTS DRIVE, TURN KET TURVE, MILONG MORENI HEIGHTS DRIVE, TURN RIGHT DRIVE, TURN RIGHT DRIVE, MILONG HAVEN RIGHT INTO CHATSTI STREET. NTO MORENI HEIGHTS DRIVE INTO PELICAN DRIVE, ALONG PELICAN DRIVE TORN RIGHT INTO HAVENSIDE DRIVE, ALONG MAVENSIDE DRIVE, TORN RIGHT INTO HAVEN ALONG INPALA DRIVE INTO MERANTI STREET, ALONG MERANTI STREET, INTO MOBENI HEIGHTS DRIVE, ALONG MOBENI HEIGHTS DRIVE, TURN RIGHT INTO HIGGINSON HIGHWAY, INTO GRIMSBY ROAD, ALONG GRIMSBY ROAD, TURN LEFT INTO SOUTH COAST ROAD, ALONG SOUTH COAST ROAD, TURN LEFT INTO TRENT ROAD, ALONG TRENT ROAD, INTO MAHARAJH ROAD (CLAIRWOOD RAILWAY STATION), PROCEED ALONG MAHARAJH ROAD, TURN LEFT INTO SEAWARD ROAD, ALONG SEAWARD ROAD, INTO UMHLATUZANA ROAD, ALONG UMHLATUZANA ROAD, TURN LEFT INTO MOWAT ROAD, ALONG MOWAT ROAD, TURN LEFT INTO HARDEN AVENUE, SEAVIEW, INDUSTRIAL AREA. SUBJECT TO RESTRICTION

THAT NO PASSENGERS BE PICKED UP OR SET DOWN ON SOUTH COAST ROAD.

INWARDS

INWARDS FROM INDUSTRIAL AREA, HARDEN AVENUE, SEAVIEW, ALONG HARDEN AVENUE, TURN RIGHT INTO MOWAT ROAD, ALONG MOWAT ROAD, TURN RIGHT INTO UMHLATUZANA ROAD, ALONG UMHLATUZANA ROAD INTO SEAWARD, ALONG SEAWARD TURN RIGHT INTO MAHARAJH, ALONG MAHARAJH ROAD (CLAIRWOOD RAILWAY STATION), THEN INTO TRENT ROAD, ALONG TRENT ROAD TURN RIGHT INTO MAHARAJH, ALONG SOUTH COAST ROAD TURN RIGHT INTO GRIMSBY ROAD, ALONG GRIMSBY ROAD, INTO HIGGINSON HIGHWAY, ALONG HIGGINSON HIGHWAY TO LEFT INTO MOBENI HEIGHTS DRIVE, ALONG MOBENI HEIGHTS DRIVE INTO MERANTI STREET, ALONG MERANTI STREET, INTO IMPALA DRIVE, ALONG IMPALA DRIVE, TURN LEFT INTO HAVENSIDE DRIVE, TURN LEFT INTO PELICAN DRIVE, ALONG PELICAN DRIVE, INTO WESTCLIFF DRIVE, ALONG WESTCLIFF DRIVE, TURN LEFT INTO FLORENCE NIGHTINGALE DRIVE, ALONG FLORENCE NIGHTINGALE DRIVE, TURN LEFT INTO CHATSWORTH CIRCLE, ALONG CHATSWORTH CIRCLE (R.K. HOSPITAL) PROCEED ALONG CHATSWORTH CIRCLE, TURN LEFT INTO ARENA PARK DRIVE, ALONG MONTDENE DRIVE TURN LEFT INTO CROFTDENE DRIVE, ALONG GROFTDENE DRIVE TURN RIGHT INTO MONTDENE DRIVE, ALONG MONTDENE DRIVE TURN LEFT INTO CROFTDENE DRIVE, ALONG CHATSWORTH CIRCLE, TURN LEFT INTO ARENA PARK DRIVE, ALONG MARDA PARK DRIVE TURN LEFT INTO CROFTDENE DRIVE, ALONG GROFTDENE DRIVE TURN RIGHT INTO MONTDENE DRIVE, ALONG MONTDENE DRIVE TURN LEFT INTO ARENA PARK DRIVE ALONG ABENA PARK DRIVE TURN RIGHT INTO MONTDENE DRIVE, ALONG MONTDENE DRIVE TURN LEFT INTO ARENA PARK DRIVE ALONG ARENA PARK DRIVE TURN RIGHT INTO MONTDENE DRIVE, ALONG MONTDENE DRIVE TURN LEFT INTO ARENA PARK DRIVE ALONG ARENA PARK DRIVE TURN DADA TO ARENA PARK DRIVE TURN LEFT INTO CROFTDENE DRIVE, ALONG ADENDA PARK DRIVE TURN RIGHT INTO MONTDENE DRIVE, ALONG MONTDENE DRIVE TURN LEFT INTO ARENA PARK DRIVE ALONG ARENA PARK DRIVE TURN DADA TO ARENA PARK DRIVE TURN RIGHT INTO ARENA PARK DRIVE, ALONG MONTDENE DRIVE TURN LEFT INTO ARENA PARK DRIVE DRIVE ALONG ARENA PARK DRIVE TURN DADA TO ARENA PARK DRIVE TURN RIGHT INTO ARENA PARK DRIVE TURN RIGHT INTO ARENA PARK DRIVE TURN RIGHT INTO ARENA PARK DRIVE TU AHEAD PARK DRIVE TURN LEFT INTO CHOFTDENE DRIVE, ALONG CHOFTDENE DRIVE TURN HIGHT INTO MONTDENE DRIVE, ALONG MONTDENE DRIVE TURN LEFT INTO ARENA PARK DRIVE, ALONG ARENA PARK DRIVE TURN LEFT INTO ARENA PARK DRIVE ALONG ARENA PARK DRIVE TURN LEFT INTO ARENA PARK DRIVE, ALONG MOORTON DRIVE, ALONG MOORTON DRIVE, ALONG ARENA PARK DRIVE TURN LEFT INTO ARENA PARK DRIVE TURN LEFT INTO ARENA PARK DRIVE TURN LEFT INTO ARENA PARK DRIVE TURN ALONG MOORTON DRIVE, ALONG ARENA PARK DRIVE TURN ALONG AND AND ALONG ARENA PARK DRIVE TURN ALONG AND AND AS TREET, ALONG ARANADA STREET TURN ALONG ARANADA STREET ALONG ARANADA STREET TURN ARANA AND HENCH ARANA AND HENCH ARANA ARANA ARANA ANTA AND HENCH ARANA AND HENCH ARANA AND ALONG ARANADA STREET TURN ALONG ARANA AND HENCH ARANA AND HENCH ARANA AND ALONG A

HAT NO PASSENGERS BE PICKED UP OR SET DOWN ON SOUTH COAST ROAD. ROUTE FIFTY-ONE

PASSENGERS WHO ARE IN POSSESSION OF VALID RAIL OR S.A. TRANSPORT SERVICE TICKETS AND PARCELS ON A VEHICLE HIRE BASIS ON BEHALF

TO THE S.A. TRANSPORT SERVICES. ON ROUTES OR WITHIN AREAS COVERED BY PERMITS ISSUED TO THE S.A. TRANSPORT SERVICES BY LOCAL TRANSPORTATION BOARD WITHIN THE

ON ROUTES OF WITHIN AIR AS OVERLED BY FERMING ISSUED TO THE SALE T

TOWNSHIP AND RETURN. SUBJECT TO THE EXPLICIT CONDITION

THAT THE CONVEYANCE OF SUCH A GROUP OF PERSONS MAY ONLY BE UNDERTAKEN IF THE SAME GROUP OF PERSONS UNDERTAKE THE FORWARD AND THE RETURN JOURNEY AS A PARTY FOR THE EXCLUSIVE MUTUAL PURPOSE TO ATTEND ONE OR MORE OF THE FOLLOWING OCCASIONS.

(I) A WEDDING

(II) A FUNERAL (III) A RELIGIOUS GATHERING

IV) A SPORT MEETING. EITHER AS COMPETITORS OR AS SPECTATORS

V) A PICNIC OF ANY OTHER SIMILAR FORM OF ORGANISED AMUSEMENT OR RECREATION.

1		transport		GAZETTE	
2		Department:			
		Transport			
	ANALASSA KALE SALAS	Province of KwaZulu-Natal		REGION: ALL	
1)	Application Nun	nber: APP0146626	2)	Gazette Number: LGKZNG38-2022-DEC	
3)	Applicant: B RA ID NO. 50100701 Association: DU		4)	Applicant Address: P O BOX 1186 VERULAM DURBAN KWA-ZULU NATAL 4340	
5)	Existing Licence ID NO. NOT APF	e Holder: NOT APPLICABLE PLICABLE	6)	Existing Licence Holder Address: NOT APPLICABLE	
7)	Type of applicat	tion: NEW OPERATING LICENCE	8)	Operating Licence Number: NOTAVAILABLE	
9)	Vehicle Type: M		10)	1 X 18 (SEATED) + 0 (STANDING)	
11)	Region: GREAT	ER NORTH			
12.1	21004R22027Q1	0049654 - DURBAN TO STANGER			
	STREET BECOM		D HIGHW	ICE STREET BECOMING OLD FORT ROAD, LEFT INTO STANGER AY, BECOMING P398, LEFT P445, RIGHT N2, R74, LEFT INTO KING JRN ALONG THE SAME ROUTE IN REVERSE.	
				OLD STREET BECOMING CANONGATE ROAD, RIGHT TO JOIN N3 TO BALCOM STREET TAXI RANK, STANGER AND RETURN.	
		IK IN BALCOM STREET (STANGER) RIGHT INTO R74, ON RA INTO GREY STREET, RIGHT INTO PRINCE EDWARD STREI		DUTH, LEFT N3, LEFT OLD DUTCH ROAD, BECOMING ALICE NTO BROOK STREET TAXI RANK 55.	
12.2	21004R22027Q1	0049655 - DURBAN TO STANGER			
	STREET BECOM		02, RIGHT	D ALICE STREET BECOMING OLD FORT ROAD, LEFT INTO STANGER INTO MARKET LANE INTO TONGAAT TAXI RANK AND RETURN TO BAN.	
12.3		0049750 - DURBAN TO STANGER ED TAXI RANK IN DURBAN TO APPROVED TAXI RANK IN ST	ANGER D	IRECT AND RE TURN	
				GYLE ROAD AND JOIN M4, INTO AND ALONG M4, INTO R214 VIA T INTO BALCOMBE ROAD TO KWA DUKUZA/STANGER TAXI RANK	
	RETURN TRIP.				
	INTO R214 VIA U		ROAD, LI	HIEF ALBERT LUTHULI STREET, JOIN THE R102 VIA SHAKASKRAAL, EFT INTO UMGENI ROAD, RIGHT INTO LEOPOLD STREET, RIGHT NTO CARTWRIGHT FLATS TAXI RANK.	
12.4	21004R2206U200	0049656 - DURBAN TO VERULAM			
		AMP ON M41 PROCEED TO R102, RIGHT INTO WICK STREE		FT INTO FIELD STREET, RIGHT INTO OLD FORT ROAD, LEFT INTO NTO IRELAND STREET TAXI RANK AND RETURN ALONG THE SAME	
		S SET OUT IN 3A, ALONG M4, LEFT ON M27 / UMDLOTI LINH TE IN REVERSE.	(ROAD, P	ROCEED TO IRELAND STREET TAXI RANK AND RETURN ALONG	
	STANGER STRE			STREET, LEFT INTO R102 BECOMING M41, RIGHT INTO M4 MING LEOPOLD STREET, LEFT INTO GREY STREET, RIGHT INTO	
12.5	FROM APPROVE BECOMING KE M INTO ACCESS R ROUTE. ALTERNATIVE A	OAD RIGHT INTO CORNUBIA MEDIUM DENSITY HOUSING :	102, RIGH SETTLEM	IT TO JG CHAMPION DRIVE, RIGHT TO CHRIS HANI ROAD, LEFT ENT DROP AND PICK UP PASSENGERS AND RETURN ON THE SAME	
	HOUSING AND F ALTERNATIVE B	RESIDENTIAL SETTLEMENT DROP AND PICK UP PASSENGI	ERS.	O DUBE EAST RESIDENTIAL SPINE INTO MEDIUM DENSITY OULEVARD, RIGHT TO MEDIUM DENSITY AND HIGH DENSITY	
	ALONG M41/R102 RIGHT TO DUBE EAST RESIDENTIAL SPINE LEFT TO CORNUBIA BOULEVARD, RIGHT TO MEDIUM DENSITY AND HIGH DENSITY RESIDENTIAL SETTLEMENT TAXI DROP OFF AND PICK UP PASSENGERS.				

		transport Department: Transport Province of KwaZulu-Natal		GAZETTE LGKZNG38-2022-DEC REGION: ALL			
1)	Application Nun	nber: APP0146708	2)	Gazette Number: LGKZNG38-2022-DEC			
3)	Applicant: SX N ID NO. 91060661 Association: KV		4)	Applicant Address: P O BOX 284 KWAMBONAMBI 3915			
5)	Existing Licence ID NO. NOT APF	e Holder: NOT APPLICABLE LICABLE	6)	Existing Licence Holder Address: NOT APPLICABLE			
7)	Type of applicat	ion: NEW OPERATING LICENCE	8)	Operating Licence Number: NOTAVAILABLE			
9)	Vehicle Type: M	INIBUS	10)	1 X 15 (SEATED) + 0 (STANDING)			
11)	Region: KING C	ETSHWAYO					
12.1	2207UV22074410	0055893 - KWAMBONAMBI TO MTUBATUBA					
	THE ROAD, TUR ALTERNATIVE: FROM KWAMBO THE ROAD, TUR	N LEFT INTO N2 FREEWAY, PASS PENICUICK, TEZA NAMBI TAXI RANK IN REGIA STREET AT KWAMBON N LEFT ONTO N2 FREEWAY, PASS PENICUICK, TEZ	A, SAFARI, KWAM AMBI, GO DOWN	THE ROAD (REGIA STREET), TURN RIGHT INTO P232, GO DOWN SANI. THE ROAD (REGIA STREET), TURN RIGHT INTO P232, GO DOWN MSANI, TURN RIGHT INTO R618, RIGHT INTO THE PLATZA RANK,			
12.2		RETURN WITHOUT PASSENGERS. 0055891 - SOKHULU TO KWAMBONAMBI					
12.2	FROM SOKHULL			MILL, PASS MALANGA PAN, PASS QEDUSIZI BOTTLE STORE, GO IN THE ROAD TO KWAMBONAMBI TAXI RANK.			
12.3	2207UV2207W31	0055890 - KWAMBONAMBI TO RICHARDS BAY					
	TURN LEFT TO N		LENI, TURN LEFT	THE ROAD (REGIA STREET), TURN RIGHT TO P232, GO DOWN I TO D249, GO UP THE ROAD TURNING LEFT TO KRUGERRAND /ITH PASSENGERS			
12.4	2207UV2209Q91	0055894 - KWAMBONAMBI TO NHLABANE RESERVE					
		NAMBI TAXI RANK IN REGIA STREET, GO DOWN TH N RIGHT INTO TANER ROAD, GO DOWN TO B-RANK		2207UV2209Q910055894 - KWAMBONAMBI TO NHLABANE RESERVE FROM KWAMBONAMBI TAXI RANK IN REGIA STREET, GO DOWN THE ROAD (REGIA STREET), TURN RIGHT INTO P232, GO DOWN, TURN LEFT ONTO N2			

		transport Department: Transport Province of KwaZulu-Natal		GAZETTE LGKZNG38-2022-DEC REGION: ALL
1)	Application Nun	nber: APP0146709	2)	Gazette Number: LGKZNG38-2022-DEC
3)	Applicant: AM M ID NO. 61072157 Association: KW		4)	Applicant Address: P O BOX 110 KWAMBONAMBI 3915
5)	Existing Licence ID NO. NOT APF	e Holder: NOT APPLICABLE [•] LICABLE	6)	Existing Licence Holder Address: NOT APPLICABLE
7)	Type of applicat	tion: NEW OPERATING LICENCE	8)	Operating Licence Number: NOTAVAILABLE
9)	Vehicle Type: M	INIBUS	10)	1 X 15 (SEATED) + 0 (STANDING)
11)	Region: KING C	ETSHWAYO		
12.1	FROM KWAMBO THE ROAD, TUR ALTERNATIVE: FROM KWAMBO THE ROAD, TUR	N LEFT INTO N2 FREEWAY, PASS PENICUICK, TEZA, S. NAMBI TAXI RANK IN REGIA STREET AT KWAMBONAM	AFARI, KWAM BI, GO DOWN	THE ROAD (REGIA STREET), TURN RIGHT INTO P232, GO DOWN ISANI. THE ROAD (REGIA STREET), TURN RIGHT INTO P232, GO DOWN WSANI, TURN RIGHT INTO R618, RIGHT INTO THE PLATZA RANK,
12.2	2207UV2207UV00055891 - SOKHULU TO KWAMBONAMBI FROM SOKHULU TAXI RANK, GO DOWN MAPHELANE ROAD, PASS CASOLINE SAW MILL, PASS MALANGA PAN, PASS QEDUSIZI BOTTLE STORE, GO ACROSS N2 FREEWAY, GO UP P232 ROAD, TURN LEFT TO REGIA STREET, GO DOWN THE ROAD TO KWAMBONAMBI TAXI RANK.			
12.3	2207UV2207W310055890 - KWAMBONAMBI TO RICHARDS BAY FROM KWAMBONAMBI TAXI RANK IN REGIA STREET AT KWAMBONAMBI, GO DOWN THE ROAD (REGIA STREET), TURN RIGHT TO P232, GO DOWN TURN LEFT TO N2 FREEWAY, GO DOWN PASS MPOSA, PASS ENSELENI, TURN LEFT TO D249, GO UP THE ROAD TURNING LEFT TO KRUGERRAND ROAD, GO DOWN TO CBD TAXI RANK AT RICHARDS BAY, OFFLOAD AND RETURN WITH PASSENGERS			
12.4	2207UV2209Q910055894 - KWAMBONAMBI TO NHLABANE RESERVE FROM KWAMBONAMBI TAXI RANK IN REGIA STREET, GO DOWN THE ROAD (REGIA STREET), TURN RIGHT INTO P232, GO DOWN, TURN LEFT ONTO N2 FREEWAY, TURN RIGHT INTO TANER ROAD, GO DOWN TO B-RANK, OFFLOAD AND RETURN WITHOUT PASSENGERS.			

		transport Department:		GAZETTE LGKZNG38-2022-DEC
4	ALL	Transport Province of KwaZulu-Natal		REGION: ALL
1)	Application Nur	nber: APP0146765	2)	Gazette Number: LGKZNG38-2022-DEC
3)	Applicant: SM M ID NO. 73021103 Association: MG		4)	Applicant Address: 595 MZUNGULU ROAD MOLWENI 3652
5)	Existing Licenc ID NO. 63091653	e Holder: TE MCHUNU 347088	6)	Existing Licence Holder Address: P.O BOX 40 LINK HILLS 3652
7)	Type of application	tion: RENEWAL AND DECEASED TRANSFER	8)	Operating Licence Number: LGKZN1503000477
9)	Vehicle Type: N		10)	1 X 15 (SEATED) + 0 (STANDING)
11)	Region: DURBA			
12.1		0047574 - CHARTER SERVICE.	0.000	
12.2	_	I TAXI RANK TO POINT WITHIN THE PROVINCE OF KZN 10047572 - MOLWENI TO HILLCREST.	UNLY,NO PIC	KING UP OR SETTING OF PASSENGERS AT EN ROUTE.
				AIN ROAD (R103) PROCEED TO A TAXI STOP NEAR BUS TOYOTA
	AND THEN TUR	N BACK AT ASHLEY DRIVE TO HILLCREST TAXI RANK A		
12.3		0047575 - MOLWENI TO WATERFALL.	· · _ – –	
L		I TAXI RANK, TURN RIGHT TO INANDA ROAD AND TURN NDA ROAD AND DRIVE INTO WATERFALL TAXI RANK AN		IK RD AND THEN TURN RIGHT TO ROCK ROAD AND THEN TURN CK TO MOLWENI TAXI RANK ALONG THE SAME ROUTE.
12.4	2206NE2206RK0	0047577 - HILLCREST TO PINETOWN.		
		ST TAXI RANK LEFT INANDA ROAD, LEFT OLD MAIN ROA RSON ROAD AND INTO ANDERSON ROAD TAXI RANK A		T TO M13 AND TURN LEFT TO OLD MAIN ROAD AND THEN TURN
12.5	_	0047578 - MOLWENI TO KLOOF.		
	KRANSKLOOF N			K ROAD AND TURN RIGHT INTO BRIDLE ROAD AND PROCEED PAST ROAD TURN RIGHT INTO OLD MAIN ROAD INTO VILLAGE
12.6	2206O52206LS0	0047579 - MOLWENI TO DURBAN.		
	VALLEY AND PF		NORTH, INT	THEN TURN LEFT INTO M13 AND LEFT INTO N3 AT PARADISE O OLD DUTCH ROAD, TURN RIGHT INTO MARKET ROAD, RIGHT ROCEED INTO THE ALLOCATED TAXI RANK.
	RETURN.			
				EFT INTO WEST STREET, LEFT INTO RUSSEL STREET AND TAXI RANK ALONG THE SAME ROUTE IN THE OPPOSITE
12.7	2206OZ2206PA0	0047581 - WYEBANK TO NEW GERMANY - PINETOWN A	ND RETURN.	
	FROM WYEBANK TAXI RANK TURN LEFT TO HILLTOP ROAD, AND TURN LEFT INTO CRESCENT THEN TURN RIGHT INTO HILLTOP ROAD, TURN RIGHT INTO WYEBANK ROAD, AND TURN LEFT INTO GLAMIS ROAD, THEN CROSS INTO SANDER ROAD AND TURN LEFT INTO CONVENTRY AVENUE AND LEFT INTO SHEPSTONE ROAD, RIGHT INTO BLASE ROAD AND TURN RIGHT INTO CHELSEA AVENUE AND LEFT INTO SCOM ROAD, LEFT INTO LEFT INTO FALCON ROAD, RIGHT INTO VOLEK ROAD, THEN PROCEED ON STAPLETON ROAD, RIGHT INTO OLD MAIN ROAD, RIGHT INTO ESCOM ROAD, LEFT INTO SUFFERT STREET, RIGHT INTO VOLEK ROAD, THEN PROCEED ON STAPLETON ROAD, RIGHT INTO DEVON ROAD, LEFT INTO SUFFERT STREET, RIGHT INTO MASON STREET, RIGHT INTO OPPENHEIMER STREET, LEFT INTO DEVON ROAD RIGHT INTO OPPENHEIMER STREET, RIGHT INTO BEVISS ROAD, LEFT INTO CHERRY ROAD, LEFT INTO HENWOOD ROAD AND TURN RIGHT INTO CHERRY ROAD, LEFT INTO GLENUGIE ROAD, TO REJOIN CROMPTON STREET ALONG CROMPTON STREET, RIGHT INTO SCOTT ROAD, LEFT INTO CHERRY ROAD, LEFT INTO GLENUGIE ROAD, THEN PROCEED ON MODIE STREET, RIGHT INTO HILL STREET THEN JOIN ANDERSON ROAD AND RANK AT ANDERSON ROAD TAXI RANK AN RETURN TO WYBANK ALONG THE SAME ROUTE.			
12.8		0047582 - WYEBANK TO PINETOWN.		
	AND TURN RIGH RIGHT INTO WY ROAD RIGHT MI PIRRIE CRESCE STREET,TURN F	IT INTO ALMOND AVENUE AND RIGHT INTO ALOE AVEN EBANK ROAD AND TURN RIGHT INTO THUTHUKA DRIVE OONI CRESCENT, LEFT UMUNGA ROAD, RIGHT WYBANK INT AND RIGHT INTO GLAMIS ROAD THEN TURN RIGHT	IUE AND LEF E AND LEFT II K ROAD THEN INTO BOSSE IGIE ROAD AI	N RIGHT TO ORCHID AVENUE AND TURN LEFT INTO DAISY LANE T INTO CHERRY ROAD,AND TURN RIGHT INTO CIRCLE DRIVE AND NTO WYEBANK ROAD,RIGHT INTO UMUNGA ROAD,LEFT UMUNGA N TURN LEFT INTO GLAMIS ROAD AND TURN RIGHT INTO GORDON STREET AND RIGHT INTO BOHMER ROAD CROSS INTO HIGH NO TURN RIGHT INTO KINGS ROAD AND LEFT INTO ANDERSON YBANK TAXI RANK.
	AND LEFT INTO BOSSE STREET INTO BEARE DF AND LEFT INTO	WYBANK ROAD AND RIGHT INTO THUTHUKA DRIVE AN RIGHT INTO BOHMER ROAD THEN CROSS INTO HIGH S IVE,CROSS TO JOIN FAIRVIEW CRESCENT AND RIGHT	D LEFT INTO SREET AND F INTO FERNLI ND TURN RIG	INTO UMDONI CRESCENT AND TURN LEFT INTO UMUNGA ROAD WYBANK ROAD, THEN LEFT INTO GLAMIS ROAD, TURN RIGHT INTO RIGHT INTO MANORS ROAD AND RIGHT INTO DOONE ROAD, LEFT EIGH ROAD LEFT INTO TYRONE SPY, RIGHT INTO PADFIELD ROAD HT INTO KINGS ROAD AND LEFT INTO ANDERSON ROAD INTO I RANK.
	WYBANK ROAD PROCEED INTO ROAD,LEFT INTO RIGHT INTO CH INTO VILLAGE F	RIGHT INTO MARIEVALE DRIVE AND TURN RIGHT INTO KLOOFLANDS ROAD AND LEFT INTO BUCKINGHAM RO O DOUGLAS ROAD AND TURN LEFT INTO KLOOF FALLS URCH ROAD,PROCEED TO WILLINGDON AVENUE TURN	KRANTZVIEN AD AND LEF ROAD AND F RIGHT INTO	KUHLE ROAD AND TURN RIGHT INTO ROCK AND TURN RIGHT INTO W ROAD AND TURN LEFT INTO EDWIN SWALES ROAD AND I INTO EMOLWENI ROAD AND RIGHT INTO DAN PIENAAR RIGHT INTO IMPANGELE ROAD,TURN LEFT INTO ABELIA ROAD AND PIONEER ROAD,PROCEED INTO OLD MAIN ROAD,AND TURN LEFT GHT INTO ANDERSON ROAD INTO ANDERSON TAXI RANK AND

		transport Department: Transport Province of KwaZulu-Natal	GAZETTE LGKZNG38-2022-DEC REGION: ALL
12.9	2206OZ2206R400	0049196 - WYEBANK AND WESTMEAD.	
	RIGHT INTO WY ROAD, HILLCLIM ROAD, TURN LEI TURN RIGHT INT	EBANK ROAD, PROCEED TO PIONEER ROAD, TURN IB ROAD INTO GOODWOOD ROAD, PROCEED TO P.I FT INTO SUKUZA ROAD, TURN RIGHT INTO KYLAMI I'O ALBERT ROAD, TURN LEFT INTO WESTMEAD RO	EED TO UMGABABA ROAD AND TURN BACK BY THE SAME ROAD AND TURN LEFT INTO M13 AND RIGHT INTO RICHMOND ROAD, TURN RIGHT TO TRAFFORD I.C. GROUP AND RETURN BY THE SAME ROUTE AND TURN RIGHT INTO HILLCLIMB IOAD, TURN LEFT INTO CIRCUIT ROAD AND TURN LEFT INTO MALCOLM ROAD, D AND TURN LEFT INTO RICHMOND ROAD, CROSS INTO OLD MAIN ROAD AND ANK AND RETURN TO WYEBANK ALONG THE SAME ROUTE.
12.10	2206OZ21004R00	0049197 - WYEBANK TO DURBAN.	
	FROM MOLWENI TAXI RANK PROCEED BY WYBANK ROAD, TURN LEFT INTO GLAMIS ROAD, CROSS TO SANDER ROAD, TURN LEFT INTO CONVENTRY AVENUE, TURN RIGHT INTO SHEPSTONE ROAD, TURN LEFT INTO OLD MAIN ROAD, TURN RIGHT INTO STAPLETON ROAD, LEFT INTO M13 JOIN N3 TOWARDS DURBAN, LEFT INTO BEREA ROAD NORTH, PROCEED TO JOIN OLD DUTCH ROAD, RIGHT INTO MARKET ROAD, RIGHT INTO UNIVERSITY AVENUE, RIGHT INTO LANCERS LANE, RIGHT INTO WILLS ROAD AND RANK AT WILLS ROAD TAXI RANK. RETURN ALONG WARWICK AVENUE/MARKET ROAD, LEFT INTO WEST STREET, LEFT INTO RUSSEL STREET AND PROCEED DIRECTLY INTO WESTER FREEWAY (N3)AND RETURN TO MOLWENI TAXI RANKALONG THE SAME ROUTE IN THE OPPOSITE DIRECTION.		
12.11	2206RK2206RK0	0047568 - MOLWENI TO PINETOWN	
		13 PROCEED AND TURN LEFT INTO OLD MAIN ROAD	DCEED PASS WATERFALL TO HILLCREST THEN TURN LEFT TO OLD MAIN ROAD AND TURN RIGHT TO ANDERSON RD. INTO ANDERSON RD. TAXI RANK AND
12.12	2206RK2206RK0	0047569 - MOLWENI TO NEW GERMANY	
	MAIN ROAD IN P		D TURN LEFT OLD MAIN RD. AND TURN LEFT TO M13 AND TURN LEFT TO OLD HEN TURN RIGHT TO LAUTH ROAD AND TURN LEFT TO CROMPTON STREET AND JND AND RETURN BY THE SAME ROUTE.
12.13	2206RK2206R400	0047571 - MOLWENI TO WESTMEAD.	
		I TAXI RANK TURN RIGHT TO INANDA RD. TURN LEF ORD ROAD LEFT TO ALEXANDER ROAD, LEFT ALEX.	OLD MAIN ROAD AND TURN LEFT TO M13 TURN RIGHT TO RICHMOND ROAD NDER ROAD AND RETURN BY THE SAME ROUTE.

		transport Department: Transport Province of KwaZulu-Natal		GAZETTE LGKZNG38-2022-DEC REGION: ALL
1)	Application Nun	nber: APP0146768	2)	Gazette Number: LGKZNG38-2022-DEC
3)	Applicant: RK M ID NO. 62090904 Association: NH		4)	Applicant Address: P O BOX 10041 MEERENSEE 3901
5)	Existing Licence ID NO. 56092556	e Holder: OM MTHETHWA 526080	6)	Existing Licence Holder Address: PO BOX 10041 MEERENSEE 3901
7)	Type of applicat	tion: DECEASED TRANSFER	8)	Operating Licence Number: LGKZN0703001299
9)	Vehicle Type: M	INIBUS	10)	1 X 15 (SEATED) + 0 (STANDING)
11)	Region: KING C	ETSHWAYO		
12.1	2209Q922074410	0052128 - NHLABANE TO MTUBATUBA		
	FROM SOKHULL	J TAXI RANK INTO ZM 350, TURN RIGHT TO N2 - R	102 TO MTUBATUB	A TAXI RANK DIRECT AND RETURN.
12.2		0052129 - NHLABANE TO KWAMBONAMBI J TAXI RANK INTO ZM 350, CONTINUE WITH ZM 35	0 AND CROSS N2 F	102 TO KWA-MBONAMBI TAXI RANK, DIRECT AND RETURN.
12.3	FROM SOKHULL	MEERENSEE, DROP PASSENGERS ONLY, ANGLEF		5, JOIN WITH D1559, TURN RIGHT INTO RBM ROAD, CONTINUE JOHN ROSS PARKWAY R34 TO CBD TAXI RANK, RICHARDSBAY,
12.4	FROM SOKHULL	0052131 - NHLABANE TO EMPANGENI J TAXI RANK INTO ZM350, LEFT TO P515, RIGHT T(J R34 TO EMPANGENI, A-RANK, DIRECT AND RETU		MEERENSEE, DROP PASSENGERS ONLY, ANGLERS ROD,

		transport Department: Transport Province of KwaZulu-Natal		GAZETTE LGKZNG38-2022-DEC REGION: ALL
1)	Application Nun	nber: APP0146769	2)	Gazette Number: LGKZNG38-2022-DEC
3)	Applicant: RK M ID NO. 62090904 Association: NH		4)	Applicant Address: P O BOX 10790 MEERENSEE 3901
5)	Existing Licence ID NO. 56092556	e Holder: OM MTHETHWA 526080	6)	Existing Licence Holder Address: PO BOX 10041 MEERENSEE 3901
7)	Type of applicat	tion: DECEASED TRANSFER AND NEW OPERATING	8)	Operating Licence Number: LGKZN0703000666
9)	Vehicle Type: M	INIBUS	10)	1 X 15 (SEATED) + 0 (STANDING)
11)	Region: KING C	ETSHWAYO		
12.1		0052128 - NHLABANE TO MTUBATUBA J TAXI RANK INTO ZM 350, TURN RIGHT TO N2 - R102 TO MT	UBATUB	A TAXI RANK DIRECT AND RETURN.
12.2	2209Q92207UV10052129 - NHLABANE TO KWAMBONAMBI FROM SOKHULU TAXI RANK INTO ZM 350, CONTINUE WITH ZM 350 AND CROSS N2 R102 TO KWA-MBONAMBI TAXI RANK, DIRECT AND RETURN.			R102 TO KWA-MBONAMBI TAXI RANK, DIRECT AND RETURN.
12.3	FROM SOKHULL	MEERENSEE, DROP PASSENGERS ONLY, ANGLERS ROD, R		5, JOIN WITH D1559, TURN RIGHT INTO RBM ROAD, CONTINUE JOHN ROSS PARKWAY R34 TO CBD TAXI RANK, RICHARDSBAY,
12.4	FROM SOKHULL	0052131 - NHLABANE TO EMPANGENI J TAXI RANK INTO ZM350, LEFT TO P515, RIGHT TO RBM RO I R34 TO EMPANGENI, A-RANK, DIRECT AND RETURN.	AD, VIA I	MEERENSEE, DROP PASSENGERS ONLY, ANGLERS ROD,

	\ \$			
	transp	ort		GAZETTE
0	Departmen	t:		LGKZNG38-2022-DEC
	Transport			
	Province of	f KwaZulu-Natal		REGION: ALL
1)	Application Number: APP0146	783	2)	Gazette Number: LGKZNG38-2022-DEC
3)	Applicant: TS CELE		4)	Applicant Address:
	ID NO. 6304305547085 Association: KWAMBONAMBI I	LOCAL & LONG D. TAXI ASS.		P O BOX 85 KWAMBONAMBI 3915
5)	Existing Licence Holder: J NYA ID NO. 5103185190086	WO	6)	Existing Licence Holder Address: PO BOX 9656 KWAMBONAMBI 3915
7)	Type of application: NORMAL	RANSFER	8)	Operating Licence Number: LGKZN0703001396
9)	Vehicle Type: MINIBUS		10)	1 X 14 (SEATED) + 0 (STANDING)
11)	Region: KING CETSHWAYO			
12.1	2207UV2207XJ10055888 - KWAME	SONAMBI TO EMPANGENI		
	ROAD TO P497, TURN RIGHT TO	P511 TO BHUBHUBHU & MTHWANA THE KULA STREET, TURN RIGHT TO BIYELA S	N TURN BA	THE ROAD (REGIA STREET), TURN LEFT TO P232, GO UP THE CK TO P497, AGAIN PASS ZONZA, MBABE & MABHUYENI, GO DOWN IRN RIGHT TO MAIN STREET, GO TO A-RANK EMPANGENI,
12.2	2207UV2207UV00055889 - KWAM	BONAMBI TO KWANGWANASE		
				THE ROAD (REGIA STREET), TURN RIGHT TO P231, GO DOWN, COMPLEX TAXI RANK, OFFLOAD AND RETURN WITHOUT
12.3	2207UV2207W310055890 - KWAM	BONAMBI TO RICHARDS BAY		
	TURN LEFT TO N2 FREEWAY, GC		TURN LEFT	THE ROAD (REGIA STREET), TURN RIGHT TO P232, GO DOWN F TO D249, GO UP THE ROAD TURNING LEFT TO KRUGERRAND /ITH PASSENGERS
12.4	2207UV2207UV00055891 - SOKHU	JLU TO KWAMBONAMBI		
				MILL, PASS MALANGA PAN, PASS QEDUSIZI BOTTLE STORE, GO IN THE ROAD TO KWAMBONAMBI TAXI RANK.
12.5	2207UV2207UV00055892 - KWAM	BONAMBI TO DONDOTHA		
	CROSS JUNCTION (OLD MTUBAT	STREET AT KWAMBONAMBI, GO DOWN UBA ROAD), GO STRAIGHT ACROSS TO ONDITHA TAXI RANK, OFFLOAD AND RE	P497, PASS	(REGIA STREET), TURN LEFT INTO P232, GO UP THE ROAD, AT THE S TANDAZA STORE, TURN RIGHT INTO P499, PASS ESIGAGANENI, OUT PASSENGERS.
12.6	2207UV22074410055893 - KWAME	SONAMBI TO MTUBATUBA		
	FROM KWAMBONAMBI TAXI RAN THE ROAD, TURN LEFT INTO N2	K IN REGIA STREET AT KWAMBONAMBI, FREEWAY, PASS PENICUICK, TEZA, SAF	, go down Ari, kwam	THE ROAD (REGIA STREET), TURN RIGHT INTO P232, GO DOWN SANI.
		FREEWAY, PASS PENICUICK, TEZA, SA		THE ROAD (REGIA STREET), TURN RIGHT INTO P232, GO DOWN VSANI, TURN RIGHT INTO R618, RIGHT INTO THE PLATZA RANK,
12.7	2207UV2209Q910055894 - KWAM	30NAMBI TO NHLABANE RESERVE		
		K IN REGIA STREET, GO DOWN THE RO. NER ROAD, GO DOWN TO B-RANK, OFFI		STREET), TURN RIGHT INTO P232, GO DOWN, TURN LEFT ONTO N2 RETURN WITHOUT PASSENGERS.
12.8	2207UV2207UV00055883 - GOINT	ETHE TO KWA MBONAMBI,		
	FROM GOINTHETHE STORE, TUP (MAPHELANE ROAD), GO ACROS	RN LEFT PASS MNDENI, PASS MHLAHLAI S N2 FREEWAY, TO P232, TURN LEFT TO	NCNI TO MA O REGIA ST	ANAZARETHEN, BACK TO VELA, PASS CASOLINE TO P232 REET, GO DOWN TO KWAMBONAMBI TAXI RANK.
12.9	2207UV2206LS10055887 - KWAME	SONAMBI TO DURBAN STATION.		
	P232, GO DOWN, TURN LEFT TO		OWN THE R	AMBI, GO DOWN THE ROAD (REGIA STREET), TURN RIGHT TO IOAD, TURN RIGHT TO M17, GO DOWN THEN TURN LEFT TO R102,

		transport		GAZETTE
9		Department: Transport		LGKZNG38-2022-DEC
4	MANAGER SAGE	Province of KwaZulu-Natal		REGION: ALL
1)	Application Nur	nber: APP0146881	2)	Gazette Number: LGKZNG38-2022-DEC
3)	Applicant: MR M ID NO. 58090853 Association: KV		4)	Applicant Address: P O BOX 526 KWAMBONAMBI 3915
5)	Existing Licence ID NO. NOT APP	e Holder: NOT APPLICABLE PLICABLE	6)	Existing Licence Holder Address: NOT APPLICABLE
7)	Type of applicat	tion: NEW OPERATING LICENCE	8)	Operating Licence Number: LKNKZN0125888
9)	Vehicle Type: M		10)	1 X 12 (SEATED) + 0 (STANDING)
11)	Region: KING C	ETSHWAYO		
12.1	FROM GOINTHE	10055883 - GOINTETHE TO KWA MBONAMBI, ETHE STORE, TURN LEFT PASS MNDENI, PASS MHLAHLANCI OAD), GO ACROSS N2 FREEWAY, TO P232, TURN LEFT TO R	NI TO MA	NAZARETHEN, BACK TO VELA, PASS CASOLINE TO P232 REFT GO DOWN TO KWAMBONAMBI TAXI BANK
12.2	`	0055887 - KWAMBONAMBI TO DURBAN STATION.	LUIAUI	
	P232, GO DOWN		N THE R	AMBI, GO DOWN THE ROAD (REGIA STREET), TURN RIGHT TO OAD, TURN RIGHT TO M17, GO DOWN THEN TURN LEFT TO R102,
12.3	2207UV2207XJ1	0055888 - KWAMBONAMBI TO EMPANGENI		
	ROAD TO P497, AND TURN TO F		URN BA	THE ROAD (REGIA STREET), TURN LEFT TO P232, GO UP THE CK TO P497, AGAIN PASS ZONZA, MBABE & MABHUYENI, GO DOWN RN RIGHT TO MAIN STREET, GO TO A-RANK EMPANGENI,
12.4	2207UV2207UV0	00055889 - KWAMBONAMBI TO KWANGWANASE		
	FROM KWAMBC TURN LEFT TO I PASSENGERS.	NAMBI TAXI RANK IN REGIA STREET AT KWAMBONAMBI GO N2 FREEWAY, GO DOWN JOZINI 19 ROAD TO R22, DOWN TO	DOWN ITHALA	THE ROAD (REGIA STREET), TURN RIGHT TO P231, GO DOWN, COMPLEX TAXI RANK, OFFLOAD AND RETURN WITHOUT
12.5	2207UV2207W31	10055890 - KWAMBONAMBI TO RICHARDS BAY		
	TURN LEFT TO I	NAMBI TAXI RANK IN REGIA STREET AT KWAMBONAMBI, GO N2 FREEWAY, GO DOWN PASS MPOSA, PASS ENSELENI, TU 'N TO CBD TAXI RANK AT RICHARDS BAY, OFFLOAD AND RE	RN LEFT	THE ROAD (REGIA STREET), TURN RIGHT TO P232, GO DOWN TO D249, GO UP THE ROAD TURNING LEFT TO KRUGERRAND ITH PASSENGERS
12.6	2207UV2207UV0	00055891 - SOKHULU TO KWAMBONAMBI		
	FROM SOKHULU ACROSS N2 FRE	J TAXI RANK, GO DOWN MAPHELANE ROAD, PASS CASOLIN EEWAY, GO UP P232 ROAD, TURN LEFT TO REGIA STREET, (E SAW N GO DOW	/IILL, PASS MALANGA PAN, PASS QEDUSIZI BOTTLE STORE, GO IN THE ROAD TO KWAMBONAMBI TAXI RANK.
12.7	2207UV2207UV0	0055892 - KWAMBONAMBI TO DONDOTHA		
	CROSS JUNCTIO	NAMBI IN REGIA STREET AT KWAMBONAMBI, GO DOWN TH ON (OLD MTUBATUBA ROAD), GO STRAIGHT ACROSS TO P4 IL YOU REACH DONDITHA TAXI RANK, OFFLOAD AND RETUF	97, PASS	(REGIA STREET), TURN LEFT INTO P232, GO UP THE ROAD, AT THE S TANDAZA STORE, TURN RIGHT INTO P499, PASS ESIGAGANENI, OUT PASSENGERS.
12.8	2207UV22074410	0055893 - KWAMBONAMBI TO MTUBATUBA		
	FROM KWAMBO THE ROAD, TUR	NAMBI TAXI RANK IN REGIA STREET AT KWAMBONAMBI, GO IN LEFT INTO N2 FREEWAY, PASS PENICUICK, TEZA, SAFAR	DOWN I, KWAM	THE ROAD (REGIA STREET), TURN RIGHT INTO P232, GO DOWN SANI.
	THE ROAD, TUR			THE ROAD (REGIA STREET), TURN RIGHT INTO P232, GO DOWN ISANI, TURN RIGHT INTO R618, RIGHT INTO THE PLATZA RANK,
12.9	2207UV2209Q91	0055894 - KWAMBONAMBI TO NHLABANE RESERVE		
	FROM KWAMBC FREEWAY, TUR	NAMBI TAXI RANK IN REGIA STREET, GO DOWN THE ROAD N RIGHT INTO TANER ROAD, GO DOWN TO B-RANK, OFFLO/	(REGIA S	STREET), TURN RIGHT INTO P232, GO DOWN, TURN LEFT ONTO N2 RETURN WITHOUT PASSENGERS.

	transport Department: Transport Province of KwaZulu-Natal		GAZETTE LGKZNG38-2022-DEC REGION: ALL
1)	Application Number: APP0146980	2)	Gazette Number: LGKZNG38-2022-DEC
3)	Applicant: N SIKHAKHANE ID NO. 8905185857085 Association: BHEKISIZWE TAXI ASSOCIATION	4)	Applicant Address: P O BOX 37202 KRANSKOP 3268
5)	Existing Licence Holder: QC SIKHAKHANE ID NO. 6812310652088	6)	Existing Licence Holder Address: P.O. BOX 37202 NKANDLA
			3855
7)	Type of application: NORMAL TRANSFER	8)	Operating Licence Number: LGKZN0703001742
9)	Vehicle Type: MINIBUS	10)	1 X 15 (SEATED) + 0 (STANDING)
11)	Region: KING CETSHWAYO		
12.1	2207EP2206V410121267 - DOLWANE TO MELMOTH FROM DOLWANE TAXI RANK, TURN LEFT TO JOIN P16/2, PICK UP AND SK NQUTU, PICK UP AND SET DOWN PASSENGERS, TAKE THE RIGHT HAND DOWN PASSENGERS, GO AND PASS VULEKA, GO AHEAD AGAIN TILL ST SET DOWN PASSENGERS, GO PASS KTAZA, STRAIGHT ON TILL STOP SI STRAIGHT TILL PASS GARAGE, TURN LEFT ON VICTORIA STREET, TURN) TO JOIN P OP SIGN, TI GN, TURN F	30, GO DOWN AND CROSS NSUZE BRIDGE, PICK UP AND SET JRN LEFT TO JOIN R68, GO ON AND CROSS MHLATHUZE BRIDGE, IIGHT TO JOIN R34, FROM ULUNDI, SET DOWN PASSENGERS, GO
12.2	2207EP2207GY10121268 - DOLWANE TO NQUTU FROM (NKANDLA) DOLWANE TAXI RANK, TURN LEFT TO JOIN P16/2, PIC/ TAKE THE LEFT HAND TO JOIN P16/3, PICK UP AND SET DOWN PASSENC QUDENI TAXI RANK, PASS MACHUWNINI CLINIC, UP TO SLUTSHANA PICI R68, SET DOWN PASSENGERS AND GO STRAIGHT TO NQUTU, AT THE 4 TAXI RANK AND RETURN THE SAME AS ABOVE.	GERS, DRIV K UP AND S	E ON TO PASS EKOMBE POLICE STATION AND HOSPITAL, PASS ET DOWN PASSENGERS, ON THE STOP SIGN TURN LEFT TO JOIN
12.3	2207EP2206YH10121270 - 8.DOLWANE TO ULUNDI.		
	FROM (NKANDLA) DOLWANE TAXI RANK, TURN LEFT TO JOIN P16/2, PICI QUDENI AND NQUTU, PICK UP AND SET DOWN PASSENGERS, TAKE THE DOWN TILL NSUZE BRIDGE, GO ON AND PASS VULEKA TILL STOP SIGN, RIGHT TO JOIN R68, GO ON AND CROSS MHLATHUZE BRIDGE, SET DOW MTHONJANENI LODGE TILL STOP SIGN, TURN LEFT TO JOIN R66, GO DC RANK AND NO RETURN TRIPS.	RIGHT HAI SET DOWN	ND TO JOIN P90, PICK UP AND SET DOWN PASSENGERS, GO PASSENGERS ONLY, TURN LEFT TO JOIN P50/3, DRIVE 1KM, TURN TAZA, JUST AFTER KATAZA, TURN LEFT, GO STRAIGHT PASS
12.4	4 2207EP2207KA10121258 - DOLWANE TO KRANSKOP FROM (NKANDLA) DOLWANE TAXI RANK, TURN RIGHT TO JOIN R16/2, PICK UP AND SET DOWN PASSENGERS TO JOHNSONS DRIFT, PICK UP AND SET DOWN PASSENGERS, CROSS THE TUGELA BRIDGE, GO UP AND PASS GCOTHOYI, PICK UP AND SET DOWN PASSENGERS, TILL TO KRANSKOP, AT THE STOP SIGN TURN RIGHT TO KRANSKOP TAXI RANK AND RETURN		
12.5	2207EP2207EP00121259 - DOLWANE TO NKANDLA FROM (NKANDLA) DOLWANE TAXI RANK, TURN LEFT TO JOIN PICK UP AI QUDENI AND NQUTU, TAKE THE RIGHT HAND, JOIN P90, PICK UP AND SE DOWN, CROSS IT GO ON AND PASS VULEKA ON THE TARRED ROAD TILI POLICE STATION, TURN RIGHT TO NKANDLA TAXI RANK AND RETURN	ET DOWN P	ASSENGERS, GO ON TILL NSUZE BRIDGE, NO PICK UP AND SET
12.6	2207EP22071T10121260 - DOLWANE TO ESHOWE FROM (NKANDLA) DOLWANE TAXI RANK, TURN RIGHT TO JOIN P16/3, SE TURN LEFT TO JOIN P15, PICK UP AND SET DOWN PASSENGERS, GO AF TO LINDELA, AT THE STOP SIGN, SET DOWN PASSENGERS ONLY, RIGHT PASS GEORGE HOTEL AT ESHOWE, TAKE LEFT TO ESHOWE TAXI RANK	IEAD TILL N F ON P15, G	SUZE BRIDGE, PICK AND SET DOWN PASSENGERS, CROSS IT UP O AHEAD TILL STOP SIGN P50/2, TURN RIGHT, GO STRAIGHT AND

		transport Department: Transport Province of KwaZulu-Natal		GAZETTE LGKZNG38-2022-DEC REGION: ALL
1)	Application Nun	ber: APP0146998	2)	Gazette Number: LGKZNG38-2022-DEC
3)	Applicant: B GO ID NO. 56080201 Association: CH		4)	Applicant Address: 8 CAMELOT PLACE BAYVIEW 4092
5)	Existing Licence ID NO. NOT APP	• Holder: NOT APPLICABLE LICABLE	6)	Existing Licence Holder Address: NOT APPLICABLE
7)	Type of applicat	ion: NEW OPERATING LICENCE	8)	Operating Licence Number: LGKZN1203000516
9)	Vehicle Type: M	INIBUS TAXI	10)	1 X 9-16 (SEATED) + 0 (STANDING)
11)	Region: NINGIZI	MU 2		
12.1	FROM CHECKEF FLORENCE NIGH ROAD 1124 UP L DRIVE, RIGHT IN RIGHT INTO ARE INTO COLLIER A RIGHT INTO HIG ROAD, RIGHT IN ALTERNATIVELY	ITINGALE DRIVE, LEFT INTO HIGGINSON HIGHWAY, RI INTIL THE CORNER WITH KLAARWATER DRIVE, AND RI TO MOORTON DRIVE, LEFT INTO ROAD 751, LEFT INTO INA PARK DRIVE, LEFT INTO CHATSWORTH CIRCLE, R VENUE, RIGHT INTO CHATSWORTH MAIN ROAD, INTO GINSON HIGHWAY, INTO GRIMBYS ROAD, LEFT INTO S TO WARWICK AVENUE, RIGHT INTO ALICE STREET, RI	GHT INTO MAI GHT INTO CR ETURN ALON D ROAD 701, F IGHT INTO MA PELICAN DRI' SOUTH COAST GHT INTO SO VARD STREET	N STREET, LEFT INTO CHATSDENE STREET, RIGHT INTO OSSMOOR DRIVE, LEFT INTO MOORCROSS DRIVE, LEFT INTO G ROAD 1124, LEFT INTO MOORCROSS DRIVE, INTO ARENA PARK RIGHT INTO 702, RIGHT INTO ROAD 502, LEFT INTO ROAD 501, IN STREET, INTO ROAD 301, RIGHT INTO WOODHURST DRIVE, VE, LEFT INTO HAVENSIDE DRIVE, RIGHT INTO IMPALA DRIVE, F ROAD, RIGHT INTO SOUTHERN FREEWAY, LEFT INTO MOORE LDIERS WAY, RIGHT INTO PINE STREET RANK NO. 84 OR INTO RANK 116 AND RETURN ALONG PRINCE ALFRED, INTO

2		transport Department: Transport Province of KwaZulu-Natal		GAZETTE LGKZNG38-2022-DEC REGION: ALL
1)	Application Nun	nber: APP0147107	2)	Gazette Number: LGKZNG38-2022-DEC
3)	Applicant: V GC ID NO. 6210175 ⁻ Association: CH		4)	Applicant Address: 15 ROAD 747 MONTFORD CHATSWORTH KWA-ZULU NATAL 4092
5)	Existing Licence ID NO. NOT APP	• Holder: NOT APPLICABLE •LICABLE	6)	Existing Licence Holder Address: NOT APPLICABLE
7)	Type of applicat	ion: NEW OPERATING LICENCE	8)	Operating Licence Number: LKNKZN0115540
9)	Vehicle Type: M	INIBUS TAXI	10)	1 X 9-16 (SEATED) + 0 (STANDING)
11)	Region: NINGIZ	MU 2		
12.1	1 22064X21004R00050287 - CHECKERS CENTRE IN JOYHURST STREET IN CHATSWORTH, TO DURBAN: FROM CHECKERS CENTRE IN JOYHURST STREET, CHATSWORTH, RIGHT INTO MAIN STREET, LEFT INTO CHATSDENE STREET, RIGHT INTO FLORENCE NIGHTINGALE DRIVE, LEFT INTO HIGGINSON HIGHWAY, RIGHT INTO CROSSMOOR DRIVE, LEFT INTO MOORCROSS DRIVE, LEFT INTO ROAD 1124 UP UNTIL THE CORNER WITH KLAARWATER DRIVE, AND RETURN ALONG ROAD 1124, LEFT INTO MOORCROSS DRIVE, LEFT INTO ARENA PARK DRIVE, RIGHT INTO MOORTON DRIVE, LEFT INTO FOAD 751, LEFT INTO ROAD 751, LEFT INTO ROAD 501, RIGHT INTO ROAD 501, RIGHT INTO ARENA PARK RIGHT INTO ARENA PARK DRIVE, LEFT INTO CHATSWORTH CIRCLE, RIGHT INTO MAIN STREET, INTO ROAD 501, RIGHT INTO WOODHURST DRIVE, INTO COLLIER AVENUE, RIGHT INTO CHATSWORTH MAIN ROAD, INTO PELICAN DRIVE, LEFT INTO HAVENSIDE DRIVE, RIGHT INTO MOODHURST DRIVE, RIGHT INTO HIGGINSON HIGHWAY, INTO GRIMBYS ROAD, LEFT INTO SOUTH COAST ROAD, RIGHT INTO SOUTHERN FREEWAY, LEFT INTO MORE ROAD, RIGHT INTO WARWICK AVENUE, RIGHT INTO ALICE STREET, RIGHT INTO SOLDIERS WAY, RIGHT INTO PINE STREET RANK NO. 84 OR ALTERNATIVELY INTO ALBERT STREET, THEN LEFT INTO PRINCE EDWARD STREET INTO RANK 116 AND RETURN ALONG PRINCE ALFRED, INTO SMITH STREET, INTO SOUTHERN FREEWAY AND RETURN ALONG THE FORWARD ROUTE IN REVERSE.			

		transport		GAZETTE	
9		Department:		LGKZNG38-2022-DEC	
4		Transport Province of KwaZulu-Natal		REGION: ALL	
1)	Application Nur	nber: APP0147111	2)	Gazette Number: LGKZNG38-2022-DEC	
3)	Applicant: D PIL ID NO. 7107315 Association: Ch		4)	Applicant Address: 137 GREENVALE AVENUE WESTCLIFF CHARTSWORTH KWA-ZULU NATAL 4126	
5)	Existing Licence ID NO. NOT APP	e Holder: NOT APPLICABLE PLICABLE	6)	Existing Licence Holder Address: NOT APPLICABLE	
7)	Type of applicat	tion: NEW OPERATING LICENCE	8)	Operating Licence Number: LKNKZN0131086	
9) 11)	Vehicle Type: M Region: NINGIZ		10)	1 X 9-16 (SEATED) + 0 (STANDING)	
12.1	FROM PRIVATE JOYHURST STR LEFT INTO ROA INTO CROSSMO	EET, TURN RIGHT INTO CHATSWORTH CIRCLE, LEFT INT D 701, RIGHT INTO ROAD 751, RIGHT INTO MOORTON DR	O CROFTD IVE, LEFT II KLAARWAT	O SHALLCROSS RIDGE CENTRE IN LINK ROAD, TURN RIGHT INTO ENE DRIVE, RIGHT INTO MONTDENE DRIVE, LEFT INTO ROAD 702, ITO ARENA PARK DRIVE, DIRECT TO MOORCROSS DRIVE, RIGHT ER ROAD, RIGHT INTO LINK ROAD, UP UNTIL SHALLCROSS RIDGE RST STREET.	
12.2	22064X22064X00	0050284 - CHATSWORTH TOWN CENTRE TO CHATSWORT	ТН		
	INTO ERICA AVE	ENUE, RIGHT INTO SYRINGA AVENUE, LEFT INTO WOOHL	JRST DRIVE	LORENCE NIGHTINGALE DRIVE, LEFT INTO SUNSET AVENUE, LEFT 5, RIGHT INTO COLLIER AVENUE, LEFT INTO CHATSWORTH MAIN UTE IN REVERSE TO CHECKERS CENTRE IN JOYHURST STREET.	
12.3	22064X22064X00	0050285 - CHATSWORTH TO CHATSWORTH.			
	BULL-BULL DRIV	/E, LEFT INTO HAVENSIDE DRIVE, LEFT INTO SUMMERFI	ELD ROAD,	OFTDENE DRIVE, RIGHT INTO SILVERGLEN DRIVE, DIRECT INTO LEFT INTO PELICAN DRIVE, LEFT INTO SILVERGLEN DRIVE, AND D ROUTE IN REVERSE TO CHECKERS IN JOYHURST STREET.	
12.4	22064X21004R0	0050286 - CHECKERS CENTRE IN JOYHURST STREET IN (CHATSWOF	TH, TO DURBAN:	
	FROM CHECKERS CENTRE IN JOYHURST STREET, CHATSWORTH, RIGHT INTO MAIN STREET, LEFT INTO CHATSDENE STREET, RIGHT INTO FLORENCE NIGHTINGALE DRIVE, LEFT INTO HIGGINSON HIGHWAY, RIGHT INTO CROSSMOOR DRIVE, LEFT INTO MOORCROSS DRIVE, LEFT INTO ROAD 1124 UP UNTIL THE CORNER WITH KLAARWATER DRIVE, AND RETURN ALONG ROAD 1124, LEFT INTO MOORCROSS DRIVE, INTO ANERA PARK DRIVE, RIGHT INTO MOORTON DRIVE, LEFT INTO FOAD 751, LEFT INTO ROAD 751, LEFT INTO ROAD 501, RIGHT INTO ARENA PARK DRIVE, LEFT INTO CHATSWORTH CIRCLE, RIGHT INTO MAIN STREET, INTO ROAD 301, RIGHT INTO WOODHURST DRIVE, INTO COLLIER AVENUE, RIGHT INTO CHATSWORTH MAIN ROAD, LEFT INTO ANIN STREET, INTO ROAD 301, RIGHT INTO IMPALA DRIVE, INTO COLLIER AVENUE, RIGHT INTO CHATSWORTH MAIN ROAD, LEFT INTO SOUTH COAST ROAD, RIGHT INTO SOUTHERN FREEWAY, LEFT INTO ONORE ROAD, RIGHT INTO WORWICK AVENUE, RIGHT INTO ALICE STREET, RIGHT INTO SOUTHERS WAY, RIGHT INTO PINE STREET RANK NO. 84 OR ALTERNATIVELY INTO ALBERT STREET, THEN LEFT INTO PRINCE EDWARD STREET INTO RANK 116 AND RETURN ALONG PRINCE ALFRED, INTO SMITH STREET, INTO SOUTHERN FREEWAY AND RETURN ALONG THE FORWARD ROUTE IN REVERSE.				
12.5		0050287 - CHECKERS CENTRE IN JOYHURST STREET IN (,	
	FROM CHECKERS CENTRE IN JOYHURST STREET, CHATSWORTH, RIGHT INTO MAIN STREET, LEFT INTO CHATSDENE STREET, RIGHT INTO FLORENCE NIGHTINGALE DRIVE, LEFT INTO HIGGINSON HIGHWAY, RIGHT INTO CROSSMOOR DRIVE, LEFT INTO MOORCROSS DRIVE, LEFT INTO ROAD 1124 UP UNTIL THE CORNER WITH KLAARWATER DRIVE, AND RETURN ALONG ROAD 1124, LEFT INTO MOORCROSS DRIVE, LIFT INTO ROAD 1124 UP UNTIL THE CORNER WITH KLAARWATER DRIVE, AND RETURN ALONG ROAD 1124, LEFT INTO MOORCROSS DRIVE, LIFT INTO ROAD 1124 UP UNTIL THE CORNER WITH KLAARWATER DRIVE, AND RETURN ALONG ROAD 1124, LEFT INTO MOORCROSS DRIVE, INTO ARENA PARK DRIVE, RIGHT INTO MOORTON DRIVE, LEFT INTO ROAD 751, LEFT INTO ROAD 701, RIGHT INTO 702, RIGHT INTO ROAD 501, RIGHT INTO ARENA PARK DRIVE, LEFT INTO CHATSWORTH CIRCLE, RIGHT INTO MAIN STREET, INTO ROAD 301, RIGHT INTO WOODHURST DRIVE, INTO COLLIER AVENUE, RIGHT INTO CHATSWORTH MAIN ROAD, INTO PELICAN DRIVE, LEFT INTO HAVENSIDE DRIVE, RIGHT INTO MOAD TO HYE, RIGHT INTO HIGGINSON HIGHWAY, INTO GRIMBYS ROAD, LEFT INTO SOUTH COAST ROAD, RIGHT INTO PINE SIDE DRIVE, RIGHT INTO MOORE ROAD, RIGHT INTO WARWICK AVENUE, RIGHT INTO ALICE STREET, RIGHT INTO SOLDIERS WAY, RIGHT INTO PINE STREET RANK NO. 84 OR ALTERNATIVELY INTO ALBERT STREET, THEN LEFT INTO PRINCE EDWARD STREET INTO RANK 116 AND RETURN ALONG PRINCE ALFRED, INTO SMITH STREET, INTO SOUTHERN FREEWAY AND RETURN ALONG THE FORWARD ROUTE IN REVERSE.				
12.6	ROUTE 5 (FROM BY THE TAXI AS			DURBAN) IS LIMITED TO 300 VEHICLES PER DAY TO BE IDENTIFIED ST BE SUBMITTED TO THE BOARD AND THE METRO POLICE ON A	
12.7	FROM RANK NC CHATSWORTH HAVENSIDE DR	CIRCLE, RIGHT INTO FLORENCE NIGHTINGALE DRIVE, RI	GHT INTO V	HEIGHTS SHOPPING CENTRE IN IMPALA DRIVE, RIGHT INTO VESTCLIFF DRIVE, DIRECT INTO PELICAN DRIVE, RIGHT INTO CENTRE AND RETURN ALONG THE FORWARD ROUTE IN REVERSE	
12.8	22064X22064X00	0050290 - CHATSWORTH CIRCLE TO CHATSWORTH RIDG	E CENTRE.		
	CIRCLE, LEFT IN INTO MOORTON MOORCROSS D	NTO CROFTDENE DRIVE, RIGHT INTO MONTDENE DRIVE, N DRIVE, LEFT INTO ARENA PARK DRIVE , DIRECT INTO M	LEFT INTO IOORCROS K ROAD, PR	OCEED TO CHATSWORTH RIDGE CENTRE AND RETURN ALONG	
12.9	FROM RANK NO RIGHT INTO NA			INTO ROAD 701, RIGHT INTO ROAD 702, RIGHT INTO ROAD 704, LONG THE FORWARD ROUTE IN REVERSE TO RANK NO. 113 AT	

		transport Department: Transport Province of KwaZulu-Natal		GAZETTE LGKZNG38-2022-DEC REGION: ALL
1)	Application Nur	nber: APP0147121	2)	Gazette Number: LGKZNG38-2022-DEC
3)	Applicant: AH K ID NO. 67102052 Association: CH		4)	Applicant Address: 129 ROAD 710 CHATSWORTH DURBAN KWA-ZULU 4092
5)	Existing Licence ID NO. NOT APP	e Holder: NOT APPLICABLE PLICABLE	6)	Existing Licence Holder Address: NOT APPLICABLE
7)	Type of applicat	tion: NEW OPERATING LICENCE	8)	Operating Licence Number: LGKZN1203000884
9)	Vehicle Type: M	IIDIBUS	10)	1 X 22 (SEATED) + 0 (STANDING)
11)	Region: NINGIZ	MU 2		
12.1	22064X21004R0	0050287 - CHECKERS CENTRE IN JOYHURST STREE	T IN CHATSWOR	ITH, TO DURBAN:
	FLORENCE NIGI ROAD 1124 UP U DRIVE, RIGHT INTO ARI INTO COLLIER A RIGHT INTO HIG ROAD, RIGHT IN ALTERNATIVEL	HTINGALE DRIVE, LEFT INTO HIGGINSON HIGHWAY, JNTIL THE CORNER WITH KLAARWATER DRIVE, AND ITO MOORTON DRIVE, LEFT INTO ROAD 751, LEFT IN ENA PARK DRIVE, LEFT INTO CHATSWORTH CIRCLE IVENUE, RIGHT INTO CHATSWORTH MAIN ROAD, INT GINSON HIGHWAY, INTO GRIMBYS ROAD, LEFT INTO ITO WARWICK AVENUE, RIGHT INTO ALICE STREET,	RIGHT INTO CR D RETURN ALON NTO ROAD 701, F , RIGHT INTO MA TO PELICAN DRI O SOUTH COAST RIGHT INTO SO DWARD STREET	N STREET, LEFT INTO CHATSDENE STREET, RIGHT INTO OSSMOOR DRIVE, LEFT INTO MOORCROSS DRIVE, LEFT INTO G ROAD 1124, LEFT INTO MOORCROSS DRIVE, INTO ARENA PARK RIGHT INTO 702, RIGHT INTO ROAD 502, LEFT INTO ROAD 501, AIN STREET, INTO ROAD 301, RIGHT INTO WOODHURST DRIVE, VE, LEFT INTO ANORSIDE DRIVE, RIGHT INTO IMPALA DRIVE, F ROAD, RIGHT INTO SOUTHERN FREEWAY, LEFT INTO MOORE LDIERS WAY, RIGHT INTO PINE STREET RANK NO. 84 OR INTO RANK 116 AND RETURN ALONG PRINCE ALFRED, INTO OUTE IN REVERSE.

		transport Department: Transport Province of KwaZulu-Natal		GAZETTE LGKZNG38-2022-DEC REGION: ALL	
	Application Num	nber: APP0147192	•	Gazette Number: LGKZNG38-2022-DEC	
1) 3)	Applicant: SB K ID NO. 69031559	HANYILE	2) 4)	Applicant Address: P.O. BOX 84 MAHLABATHINI	
5)	Existing Licence ID NO. NOT APF	e Holder: NOT APPLICABLE PLICABLE	6)	3865 Existing Licence Holder Address: NOT APPLICABLE	
7)	Type of applicat	ion: NEW OPERATING LICENCE	8)	Operating Licence Number: NOTAVAILABLE	
9)	Vehicle Type: M	INIBUS	10)	1 X 15 (SEATED) + 0 (STANDING)	
11)	Region: ZULULA	AND			
12.1	2206YH11008Z1	0051912 - ULUNDI TO JOHANNESBURG			
	PASSING VOLKE	RUST AND JOIN N3 NORTH AND TURN LEFT INTO VOSLOOF	RUS TAXI EVILLIERS	UTH, PROCEED AND JOIN R34 NORTH, JOIN N11 NORTH TO R23 RANK, OFFLOAD AND REJOIN N3 NORTH. JOIN M1 NORTH INTO M2 S STREET AND TURN LEFT INTO WANDERERS STREET, PARK CITY IE SAME ROUTE.	
12.2	2206YH21004R1	0051909 - ULUNDI TO DURBAN			
	FROM ULUNDI PLAZA TAXI RANK JOIN PRINCESS MAGOGO ROAD AND JOIN R66, PROCEED LEFT ALONG R66 UNTIL JOINING DOKODWENI RAM PLAZA STRAIGHT INTO N3. PROCEED ALONG N3 UNTIL DURBAN, TURN LEFT INTO ALICE STREET AND OFF-LOAD, TURN RIGHT UMNGENI ROAD (R102) AND TURN RIGHT INTO OSBORNE TAXI RANK (DURBAN STATION) OFF-LOAD AND LOAD, PROCEED WITH STAMFORT HILL ROAD AND TURN RIGHT INTO ARGYLE STREET (M4) NORTH COAST, TURN LEFT INTO UMHLANGA RIDGE INTO N2 NORTH OR PROCEED WITH M4 NORTH AND JOIN N2 NORTH AT BALLITO JUNCTION. RETURN TO ULUNDI PLAZA TAXI RANK USING THE SAME ROUTE.				
12.3	2206YH2206Y41	0051906 - ULUNDI TO MELMOTH			
	MELMOTH, TUR	N LEFT INTO VICTORIA STREET INTO MELMOTH TAXI RANK	oceed to K. Retur	O KIND DINIZULU HIGHWAY (R66) AND JOIN R34, TURN LEFT TO N TO ULUNDI PLAZA TAXI RANK USING THE SAME ROUTE.	
12.4	2206YH2206YH0	0051915 - ULUNDI TO NQUTHU VIA BABANANGO			
				UTH AND JOIN R68 TO BABANANGO, OFF-LOAD AT BABANANGO RETURN BACK TO ULUNDI PLAZA TAXI RANK USING THE SAME	
12.5	2206YH22076I10	051908 - ULUNDI TO NONGOMA			
	FROM ULUNDI F TO NONGOMA, (°LAZA TAXI RANK JOIN PRINCESS MAGOGO ROAD AND PR OFF-LOAD AND LOAD. RETURN TO ULUNDI PLAZA TAXI RA	OCEED TO NK USING	D KIND DINIZULU HIGHWAY, TURN RIGHT INTO R66 AND PROCEED	
12.6	2206YH2207EP1	0051913 - ULUNDI TO NKANDLA			
	PROCEED TO N	KANDLA TAXI RANK, OFF-LOAD AND LOAD. RETURN TO UL		UTH AND JOIN R68 NORTH. TURN LEFT INTO NKANDLA ROAD AND ZA TAXI RANK USING THE SAME ROUTE.	
12.7	FROM ULUNDI F PROCEED ALON	IG THE ROAD INTO VRYHEID AND JOIN CHURCH STREET II	NTO VRYI	D KIND DINIZULU HIGHWAY (R66). TURN LEFT INTO R34 AND HEID PLAZA TAXI RANK, OFF-LOAD AND LOAD. PROCEED TO JRN TO ULUNDI PLAZA TAXI RANK USING THE SAME ROUTE.	
12.8		0051905 - ULUNDI TO EMPANGENI		JAN TO ULUNDI FLAZA TAXI NANK USING THE SAME HOUTE.	
	FROM ULUNDI F BIYELA STREET	LAZA TAXI RANK JOIN PRINCESS MAGOGO ROAD AND PR		O KIND DINIZULU HIGHWAY (R66) AND JOIN R34 AND TURN INTO XWELL OLD TAXI RANK LOAD AND OFF-LOAD. RETURN TO ULUNDI	
12.9	2206YH2209QU1	0051910 - ULUNDI TO MANDINI			
		PLAZA TAXI RANK JOIN PRINCESS MAGOGO ROAD AND JOI TURN RIGHT INTO MANDINI ROAD AND PROCEED TO MANI		ROCEED UNTIL JOINING R102 AND TURN RIGHT PASSING A TAXI RANK. RETURN TO ULUNDI PLAZA TAXI RANK USING THE	
12.10	FROM ULUNDI F GUMEDE STREE LOADING AND C		N TO JOIN ERVOIR T		
12.11	FROM ULUNDI F	G THE ROAD STRAIGHT AND PASS MAQHINGA HIGH SCHO	OL TURN	KING DINIZULU STRAIGHT TO MKHAZANE LOADING AND OFF- RIGHT TOWARDS GODLUMKHONTO PRIMARY SCHOOL AND TURN TURN BACK TO ULUNDI PLAZA TAXI RANK USING THE SAME	
12.12	KZPRERC2797128 - ULUNDI TO UNIT A (LOCAL) FROM ULUNDI PLAZA TAXI RANK TURN RIGHT TO JOIN PRINCESS MAGOGO AND TURN LEFT TO JOIN KING DINIZULU STREET, TURN LEFT TO JOIN MNYAMANA ROAD TURN LEFT TO JOIN MFOLOZI STREET AND TURN BACK TO ULUNDI PLAZA TAXI RANK USING THE SAME ROUTE.				
12.13	FROM ULUNDI F PASS UNIT C LC SECTION D AND	DADING AND OFF LOADING ALONG THE ROAD PASS, PRINC TURN LEFT TO JOIN DR. DENNIS MADIDE STREET PROCE N RIGHT TO JON F.T MDLALOSE STREET LOADING AND OF	E DABUL	T AND TURN LEFT JOIN KING ZWELITHINI STREET PROCEED AND AMANZI SCHOOL TURN RIGHT TO JOIN KING SHAKA STREET TO DENTHONJANENI STREET LOADING AND OFF LOADING ALONG G ALONG THE ROAD. TURN BACK TO ULUNDI PLAZA TAXI RANK	

		transport		GAZETTE
2		Department:		
		Transport		REGION: ALL
1.	SAME	Province of KwaZulu-Natal	·	
12.14	FROM ULUNDI F	G THE ROAD, PASS MAHLABATHINI PRIMAR	NCESS MAGOGO AND TURN RIGHT TO JOIN KIN Y SCHOOL TURN RIGHT TO JOIN P702 LOADING ULUNDI PLAZA TAX RANK USING THE SAME RC	AND OFF LOADING ALONG THE ROAD
12.15	FROM ULUNDI F JOIN P244\MAYI PROCEED TO K LOADING ALONG	WANE-MASHONA JUNCTION TURN RIGHT W WAPHINDANGENE RESERVE LOADING AND	NCESS MAGOGO STREET AND TURN RIGHT TO NTH D1721 TO NKONJENI HOSPITAL LOADING A OFF LOADING ALONG THE ROAD, PROCEED TO ZUNYAWO AND NOMDIYA AND TURN RIGHT W	ND OFF LOADING ALONG THE ROAD D KWANGILAZI STORE LOADING AND OFF
12.16	FROM ULUNDI F	PROCEED TO MHLAHLANE RESERVE LOAI	NCESS MAGOGO STREET AND TURN RIGHT TO DING AND OFF LOADING ALONG THE ROAD,PAS IG THE ROAD AND TURN BACK TO ULUNDI PLAZ	SS THWASANE HIGH SCHOOL PROCEED TO
12.17	FROM ULUNDI F RIGHT TO JOIN ROAD AND PRO ALONG THE RO LOMO RESERVE PROCEED WITH	P702 PROCEED AND PASS MASHONA, PASS CEED TO XOLO LOADING AND OFF LOADIN AD AND TURN LEFT TO XASANA RESERVE I E LOADING AND OFF LOADING ALONG THE P702 AND PASS LOMO CLINIC LOADING AN	NCESS MAGOGO STREET AND TURN RIGHT TO S ST FRANSIS, PASS KWAVUTHELA RESERVE, L G ALONG THE ROAD PROCEED TO ISPHIVA RE .OADING AND OFF LOADING ALONG THE ROAD ROAD, PROCEED TO ISIPHIVA RESERVE LOADII ID OFF LOADING ALONG THE ROAD AND PASS AND TURN BACK TO ULUNDI PLAZA TAXI RANK	OADING AND OFF LOADING ALONG THE SSERVELOMO LOADING AND OFF LOADING AND TURN BACK TO P702 PROCEED TO NG AND OFF LOADING ALONG THE ROAD MTHUNZIWOXOLO SCHOOL PROCEED
12.18	FROM ULUNDI F RIGHT TO JOIN RESERVE LOAD	P702 AND PROCEED TO NTANDAKUWELA R	NCESS MAGOGO STREET AND TURN RIGHT TO ESERVE LOADING AND OFF LOADING ALONG T PROCEED TO SANGOYANE RESERVE LOADING XI RANK USING THE SAME ROUTE.	HE ROAD, PROCEED TO MANEKWANE
12.19	FROM ULUNDI-F WITH P702 AND		NCESS MAGOOGO STREET AND TURN RIGHT T AND OFF LOADING ALONG THE ROAD, PASS W	
12.20	FROM ULUNDI -		NCESS MAGOGO AND TURN LEFT TO JOIN KING SCHOOL AND BACK TO ULUNDIPLAZA TAXI RA	
12.21	FROM ULUNDI – KING CETSHWA	YO HIGHWAY\P700 TURN RIGHT TOWARDS	RINCESS MAGOGO STREET, AND TURN LEFT TO THENGISANGAYE PRIMARY SCHOOL AND PAS RVE AND RETURN BACK WITH SAME ROUTE TO	S THOKOZA STORE LOADING AND OFF
12.22	FROM ULUNDI-F		NCESS MAGOGO STREET AND TURN LEFT TO J LEFT TO NDAYINI AND BACK TO JOIN P700 TO	
12.23	FROM ULUNDI - NQUNQE PRIMA THE ROAD AND TURN BACK TO DINDI RESERVE LOADING ALONG LOADING AND C LOADING ALONG	RY SCHOOL, PASS MLABA TRIBAL AUTHOP TURN BACK TO P700 TURN LEFT TO KWATI P700,TURN LEFT TO NTABANKULU RESERV WITH P700 LOADING AND OFF LOADING AL G THE ROAD AND TURN BACK TO P700 PRC OFF LOADING ALONG THE ROAD AND TURN	INCESS MAGOGO AND TURN LEFT TO JOIN KIN ITY SCHOOL, TURN LEFT TO NTILINGWE RESE HUTHU, PROCEED TO NKONJANE LOADING AND E LOADING AND OFF LOADING ALONG THE RO ONG THE ROAD, TURN RIGHT WITH D1702 TO I ICEED AND PASS NHLUNGWANE HIGH SCHOOL BACK TO P700 TURN RIGHT WITH D1733 TO NG AND TURN LEFT WITH HLUSHWANA PRIMARY (TE.	RVE LOADING AND OFF LOADING ALONG O OFF LOADING ALONG THE ROAD ,AND AD. TURN BACK TO P700 PROCEED TO NJOMELWANE RESERVE LOADING AND OFF . TURN LEFT TO ZILULWANE RESERVE JULWANE RESERVE LOADING AND OFF
12.24	FROM ULUNDI F LEFT TO KING C BACK TO ULUNI	ETSHWAYO\P700 PASS MGABABA RESERV DI PLAZA TAXI RANK USING THE SAME ROU	NCESS MAGOGO STREET, AND TURN LEFT TO E LOADING AND OFF LOADING ALONG THE RO, TE.	
12.25	FROM ULUNDI F	RESERVE LOADING AND OFF LOADING ALO	NCESS MAGOGO STREET AND TURN LEFT TO K NG THE ROAD PASS TSHENILOLWAZI SCHOOL L AND TURN BACK TO ULUNDI-PLAZA TAXI RAN	PROCEED TO DUMANENI AND PASS
12.26	FROM ULUNDI-F KING CETSHWA	YO AND TURN LEFT WITH D1700 PROCEED	S MAGOGO STREET AND TURN LEFT TO KING I TO HLOPHEKHULU TURN RIGHT TO D1715 PAS TO ULUNDI-PLAZA TAXI RANK USING THE SAMI	S KWAGIJIMA STORE AND TURN BACK AND
12.27	FROM ULUNDI F HIGHWAY PROC LOADING AND C P52\R66 AND TU TO EZIMFABENI ROAD, PROCEE LOADING ALONG THULASIZWE RI HOSPITAL AND	EED TO JOIN P522, PROCEED TO MADAKA I OFF LOADING ALONG THE ROAD, PROCEED INN LEFT WITH P487 TO KWACEZA PROCE RESERVE LOADING AND OFF LOADING AND OFF D TO DAMBA RESERVE LOADING AND OFF LOADING AND OFF G THE ROAD, PROCEED TO KWA BRUSH RE ESERVE LOADING AND OFF LOADING ALON	TT TO JOIN PRINCESS MAGOGO STREET AND T RESERVE LOADING AND OFF LOADING ALONG TO MAME RESERVE, LOADING AND OFF LOADI ED TO PHANGODE RESERVE LOADING AND OF DNG THE ROAD,PROCEED TO DLABANE RESER LOADING ALONG THE ROAD, PROCEED TO NHL SERVE LOADING AND OFF LOADING ALONG TH G THE ROAD, PROCEED TO KWADUVELA RESE D TO MPHONGOZINI SCHOOL LOADING AND OF	THE ROAD, PROCEED TO NDINDE RESERVE NG ALONG THE ROAD PROCEED WITH F LOADIND ALONG THE ROAD, PROCEED IVE LOADING AND OFF LOADING ALONG THE ONGA RESERVE LOADING AND OFF E ROAD, TURN WITH D1722 TO RVE, AND TURN LEFT TO THULASIZWE
12.28	FROM ULUNDI-T LEFT TO JOIN P KWAMAHLEZA F TO JOIN P704,P OGODWENI RES TURN BACK WIT	244 AND PROCEED PASS NKONJENI AREA, RESERVE AND TURN RIGHT TO JOIN 2292, ROCEED AND PASS IDLEBE STORE AND TU SERVE PROCEED TO D1718 AND TURN RIG	CESS MAGOGO STREET AND TURN RIGHT TO J AND PROCEED TO MHLAHLANE RESERVE AND ROCEED TO GOQO RESERVE, PROCEED TO KW RN RIGHT TO D1718, PASS IDLEBE SCHOOL AN HIT WITH P704 PASS MWELASE PRIMARY SCHO SITETEMU RESERVE LOADING AND OFF LOADIN	0 TURN RIGHT TO JOIN P704 PROCEED TO VANGENETSHENI RESERVE AND TURN BACK ID TURN RIGHT WITH 2293 PROCEED TO JOL PROCEED TO MLOVU RESERVE AND

		transport	GAZETTE
02		Department:	LGKZNG38-2022-DEC
		Transport	
	ANNUAL SALE	Province of KwaZulu-Natal	REGION: ALL
12.29	FROM ULUNDI P TO P522 PASS N ROAD PROCEEI LOADING AND O	DINDE RESERVE PROCEED PASS KWAMAME TURN D PASS SONKESHANA PRIMARY SCHOOL LOADING A FF LOADING ALONG THE ROAD PROCEED AND PASS	AGOGO STREET AND TURN RIGHT TO JOIN KING DINIZULU HIGHWAY PROCEED LEFT WITH D1820 TO OSUTU RESERVE LOADING AND OFF LOADING ALONG THE IND OFF LOADING ALONG THE ROAD ,PROCEED AND PASS OSUTHU SCHOOL S QUEEN KAMSWELI SCHOOL LOADING AND OFF LOADING ALONG THE ROAD ALONG THE ROAD AND TURN BACK TO ULUNDI PLAZA TAXI RANK USING THE
12.30	FROM ULUNDI P TURN RIGHT TO LANDULWAZI PF	JOIN R34 LOADING AND OFF LOADING ALONG THE F RIMARY SCHOOL AND PROCEED TO ESIGODIPHOLA F RIMARY SCHOOL LOADING AND OFF LOADING ALONG	SS MAGOGO STREET AND TURN LEFT TO JOIN KING DINIZULU HIGHWAY AND QOAD PROCEED AND PASS MAKHOSINI RESERVE AND TURN RIGHT TO RESERVE LOADING AND OFF LOADING ALONG THE ROAD, PROCEED AND PASS & THE ROAD AND TURN BACK TO ULUNDI PLAZA TAXI RANK USING THE SAME
12.31	FROM ULUNDI P PROCEED TO UL PROCEED AND (STORE LOADING LOADING ALON(PENTECOSTAL (LUNDI 19 WITH P52 AND TURN RIGHT TO JOIN R34, PF CROSS MAPHOMA BRIDGE PASS MPOFAZANA CRÈCH & AND OFF LOADING ALONG THE ROAD PROCEED AN & THE ROAD AND TURN LEFT PASS MPUNGAMHLOPF CHURCH LOADING AND OFF LOADING ALONG THE RO	SS MAGOGO STREET AND TURN LEFT TO JOIN KING DINIZULU HIGHWAY ROCEED TO EMAKHOSINI RESERVE LOADING AND OFF LOADING ALONG THE HE PROCEED TO P47 AND TURN RIGHT TO DENNY DALTON PASS MDUMEZWENI ID TURN RIGHT WITH PASS BUHLEBELANGA SCHOOL LOADING AND OFF HE POLICE STATION LOADING AND OFF LOADING ALONG THE ROAD PASS DAD PROCEED WITH D 3142 LOADING AND OFF LOADING ALONG THE ROAD AND RN BACK TO ULUNDI-PLAZA TAXI RANK USING THE SAME ROUTE.
2.32	FROM ULUNDI – PROCEED TO UL OFF LOADING AI PROCEED TO P2	LUNDI 19 WITH R 66 TO JOIN R34 PASS EMAKHOSINI I LONG THE ROAD PROCEED WITH P432 TO BABANAG 250,LOADING AND OFF LOADING ALONG THE ROAD T	ESS MAGOGO STREET AND TURN LEFT TO JOIN KING DINIZULU HIGHWAY, AND RESERVE AND TURN LEFT TO BABANANGO RESERVE WITH P432 LOADING AND O PASS KONINGSDAL FARM PROCEED AND CROSS MPEMBENI BRIDGE URN RIGHT TO JOIN P48 PROCEED TO BABANANGO LOADING AND OFF LOADING ANGO TAXI RANK AND TURN BACK TO ULUNDI –PLAZA TAXI RANK USING THE
12.33	FROM ULUNDI-P TO JOIN P522,PF LOADING ALONG LEFT TO KWA-CI LOADING AND O DAMBA RESERV PROCEED TO KY LOADING ALONG	ROCEED TO MADAKA RESERVE LOADING AND OFF LO THE ROAD, PROCEED TO MAME RESERVE, LOADIN EZA PROCEED TO PHANGODE RESERVE LOADING AI FF LOADING ALONG THE ROAD, PROCEED TO DLABS E LOADING AND OFF LOADING ALONG THE ROAD, PF VA-BRUSH RESERVE LOADING AND OFF LOADING AL	AGOGO STREET AND TURN RIGHT TO JOIN KING DINIZULU HIGHWAY PROCEED DADING ALONG THE ROAD, PROCEED TO NDINDE RESERVE LOADING AND OFF G AND OFF LOADING ALONG THE ROAD PROCEED WITH P522\ R66 AND TURN ND OFF LOADING ALONG THE ROAD, PROCEED TO EZIMFABENI RESERVE, ANE RESERVE LOADING AND OFF LOADING ALONG THE ROAD, PROCEED TO ROCEED TO NHLONGA RESERVE LOADING AND OFF LOADING ALONG THE ROAD, ONG THE ROAD, TURN WITH D172 TO THULASIZWE RESERVE LOADING AND OFF ROCEED TO P487 TURN RIGHT TO JOIN R34, TURN RIGHT AND PROCEED TO
12.34	FROM ULUNDI P		GOGO STREET AND TURN LEFT TO JOIN KING DINUZULU AND TURN LEFT TO DUMANENI RESERVE LOADING AND OFFLOADING AND BACK THROUGH THE SAME
2.35	FROM ULUNDI T ULUNDI19 AND T		AND TURN LEFT TO JOIN KING DINIZULU HIGHWAY JOIN R66, PROCEED TO TO JOIN R33, TURN LEFT AND PROCEED WITH R33 TO DUNDEE AND TURN RIGHT ING THE SAME ROUTE.
2.36	FROM ULUNDI T 19 TURN RIGHT	TO JOIN R34, PROCEED TO R33, PROCEED TO DUND	O STREET, TURN LEFT TO JOIN KING DINUZULU HIGHWAY, PROCEED TO ULUNDI EE PROCEED TO R602, PROCEED TO N11 BECOMING NEWCASTLE ROAD, NG AND LOADING AND BACK TO ULUNDI USING THE SAME ROUTE.

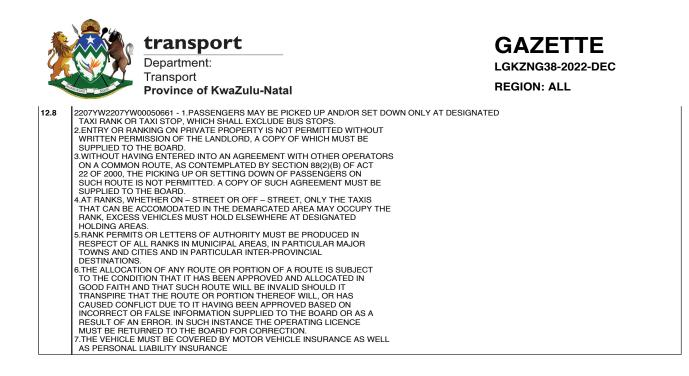
		transport Department: Transport		GAZETTE LGKZNG38-2022-DEC REGION: ALL
	Asternary Super	Province of KwaZulu-Natal		
1) 3)	Applicant: RP M ID NO. 67052506		2) 4)	Gazette Number: LGKZNG38-2022-DEC Applicant Address: HOUSE NO 0500174 DALIBO AREA
5)	Existing Licence ID NO. NOT APF	Holder: NOT APPLICABLE	6)	3242 Existing Licence Holder Address: NOT APPLICABLE
7) 9) 11)	Vehicle Type: M Region: ILEMBE		8) 10)	Operating Licence Number: NOTAVAILABLE 1 X 15 (SEATED) + 0 (STANDING)
12.1	TONGAAT TAXI TONGAAT TAXI	1047549 - TONGAAT AT EMPANGENI RANK TO EMPANGENI RANK ON MARKET LANE TURN LEFT INTO R102 GENI TAXI RANK NEAR BOXER SUPERMARKET		NGINDLOVU PASS FELIXTON TO R34 TURN LEFT AND PROCEED THE SAME ROUTE.
12.2	FROM TONGAAT	SCHOOL PROCEED INTO CROSS THE BRIDGE I	ROAD TURN LEFT TO PASS UMVOTI AND PR	NOODSBURG ROAD R614,TURN RIGHT INTO KWAMAZIBUKO, PASS OCEED TO KWA-MAPHUMULO TAXI RANK AND RETURN ALONG
12.3	FROM TONGAAT	0047546 - TONGAAT TO PIETERMARITZBURG TAXI RANK ON MARKET LANE TURN RIGHT O T OFF- RAMP INTO PIETERMARITZBURG ALON MARITZ STREET TAXI RANK, LEFT INTO CHUF	IG CHURCH STREET F	2)INTO M41 TURN SOUTH ON THE N2 TURN WEST ON N3 TAKE RIGHT INTO EAST STREET, LEFT INTO PIETERMARITZ STREET TURN ALONG THE SAME ROUTE.
12.4	FROM TAXI RAN			NG OFF, PASS QINISANI SCHOOL UP TO FAIRBREEZE GHT INTO MARKET LANE TO TONGAAT TAXI RANK.
12.5	FROM TONGAAT	TREET AND PROCEED TO STANGER TAXI RAN		JRN LEFT INTO CHIEF ALBERT LUTHULI STREET, TURN RIGHT HOPPING CENTRE AND FROM STANGER TO TONGAAT TAXI RANK
12.6	FROM TONGAAT			RN LEFT AT NOORDSBURG ROAD,R614,PASS NEWTOWN, SBHUDU, RETURN TO TONGAAT TAXI RANK ALONG THE SAME ROUTE.
12.7	FROM TONGAAT BOYD HIGHWAY DRIEFONTEIN T	(M4) TURN RIGHT INTO BALLITO DRIVE (M4),L	EFT INTO COMPENSA AD RIGHT INTO HAWK	2 TURN LEFT ONTO WATSON HIGHWAY (M43) TURN LEFT ON LEO TION BEACH ROAD TO DRIEFONTEIN TAXI RANK .FROM INS ROAD BALLITO DRIVE (M4) ACROSS N2 LEFT INTO R102 TO
12.8	FROM TONGAAT	047541 - TONGAAT TO LA MERCY TAXI RANK ON MARKET LANE TURN LEFT AT IN AVENUE, LEFT AT SOUTH BEACH ROAD TO		GHT AT WATSON HIGHWAY (M43)RIGHT AT GENAZZANO ROAD, RETURN ALONG THE SAME ROUTE.
12.9	FROM TONGAAT	0047543 - TONGAAT CBD TO BHAMSHELA TO BHAMSHELA JE TURN LEFT AT ROBOT TO R102 MAIN ROAD	TURN LEFT R614 TAK	E NOORDSBURG ROAD AND PROCEED TO BHAMSHELA TAXI
12.10	FROM TONGAAT	0047544 - TONGAAT TO CHIBINI TAXI RANK ON MARKET LANE TURN LEFT INT HT PASS DEDA SCHOOL AND PROCEED TO TH		JRN LEFT INTO NOODSBURG ROAD (R614),PASS BHAMSHELA TAXI AND RETURN ALONG THE SAME ROUTE.
12.11	FROM CHIBINI T			BHAMSHELA PASS NSUZE POLICE STATION PASS KWAMAZIBUKO NGAAT TAXI RANK AND RETURN ALONG THE SAME ROUTE.
12.12	FROM BHAMSHE	0047554 - BHAMSHELA TO KWA-MAPHUMULO ELA TAXI RANK ROAD R614 PASS NSUZE POLIC JRN TOWARDS KWA-MAPHUMULO TAXI.	CE STATION LEFT TUP	IN TO QINISANI SCHOOL CROSS THE BRIDGE TO UMVOTI T
12.13	FROM R614 ROA THE SAME ROU	TE.	DALTON TAXI RANK A	ND RETURN ALONG THE SAME ROUTE. RANK RETURN ALONG
12.14	1.PASSENGERS 2. ENTRY OR RA MUST BE SUPPL 3. WITHOUT HAV ACT22 OF 2000 SUPPLIED TO TH 4. AT RANKS WH	NKING ON PRIVATE PROPERTY IS NOT PERMI JED TO THE BOARD. /ING ENTERED INTO AN AGREEMENT WITH OT THE PICKING UP OR SETTING DOWN OF PASSI 16 BOARD.	ITTED WITHOUT THE V THER OPERATORS ON ENGERS ON SUCH RC	KI RANKS OR TAXI STOPS, WHICH SHALL EXCLUDE BUS STOPS. VRITTEN PERMISSION OF THE LANDLORD, A COPY OF WHICH A COMMON ROUTE AS CONTEMPLATED BY SECTION 88(2)(B) OF UTE IS NOT PERMITTED. A COPY OF SUCH AGREEMENT MUST BE E ACCOMMODATED IN THE DEMARCATED AREA MAY OCCUPY THE
12.15	2202H12202H100 FROM TONGAAT	0047562 - TONGAAT TO UMVOTI TAXI RANK ON MARKET LANE TURN LEFT INT		JRN LEFT NOODSBURG ROAD R614 TURN RIGHT KWAMAZIBUKO IVOTI TAXI RANK RETURN ALONG THE SAME ROUTE.
12.16	FROM TONGAAT	047542 - TONGAAT CBD TO BELVERDERE TAXI RANK TO BELVEDERE NE TURN RIGHT INTO MAIN ROAD R102 TURN F	RIGHT INTO DAHLJA R	OAD TO STATION AND PROCEED TO RANK.
12.17	FROM TONGAAT M13 JS MRWICK			AIN ROAD (R102) INTOM41 SOUTH ONTO N2 WEST INTO N3 ONTO ROAD INTO ANDERSON STREET TO PINETOWN TAXI RANK AND





2202H12206U200047533 - TONGAAT TO VERULAM FROM TONGAAT TAXI RANK ON MARKET LANE TURN RIGHT TO R102 MAIN ROAD, TURN LEFT INTO VINCENT DICKSON STREET, TURN LEFT INTO WICK STREET, LEFT INTO IRELAND STREET AND PROCEED TO THE TAXI RANK ON IRELAND STREET AND FROM VERULAM TO TONGAAT TAXI RANK ALONG THE SAME ROUTE. 12.18

		transport Department: Transport Province of KwaZulu-Natal		GAZETTE LGKZNG38-2022-DEC REGION: ALL	
1)	Application Nun	nber: APP0147300	2)	Gazette Number: LGKZNG38-2022-DEC	
3)	Applicant: TJ DL ID NO. 51081106 Association: ES		4)	Applicant Address: PO BOX 2398 ESIKHAWINI 3887	
5)	Existing Licence ID NO. 53042357	e Holder: KW DLADLA 745081	6)	Existing Licence Holder Address: PO BOX 37801 ESIKHAWINI 3887	
7)	Type of applicat	ion: DECEASED TRANSFER	8)	Operating Licence Number: LGKZN0703001338	
9)	Vehicle Type: M		10)	1 X 13 (SEATED) + 0 (STANDING)	
11)	Region: KING C	ETSHWAYO			
12.1	2207YW2207W30	00050655 - ESIKHAWINI (MPEMBENI) TO RICHARDS BAY			
	MPEMBENI (LEX PARKWAY), TUR		THE B	RAIGHT ACROSS MDLEBE MPUMA ROBOTS ALONG D887 TO 10 (P106), PAST MADLANKALA, TURN RIGHT INTO R34 (JOHN ROSS LION BOULEVARD, THEN LEFT INTO TAXI CITY RANK	
12.2	2207YW2207W30	00050647 - ESIKHAWINI TO RICHARDSBAY			
	DOWN THE B10		OSS PA	MDLEBE MPUMA (EAST), INTO MELONI (P106). CARRY STRAIGHT RKWAY), TURN LEFT WEST CENTRAL ARTERIAL CARRY STRAIGHT , RETURN ALONG THE SAME ROUTE.	
12.3	2207YW2207XJ0	0050654 - ESIKHAWINI TO EMPANGENI LOT 63			
	PARKWAY), STR		EFT INT	01567, TURN RIGHT INTO N2, LEFT INTO R34 (JOHN ROSS O PRESIDENT SWART AVENUE, OFF LOADING AT CENTRAL PARK, KI RANK EMPANGENI AND RETURN ALONG THE SAME ROUTE.	
12.4	2207YW2207W30	00050648 - ESIKHAWINI TO RICHARDS BAY VIA ALTON			
	THE B10 (P106), THE ROAD, OFF	PAST MADLANKALA, TURN RIGHT INTO R34 (JOHN ROSS PA LOADING AT BUS STOP (MARINGINI),	RKWAY	MPUMA (EAST), INTO MELONI (P106), CARRY ON STRAIGHT DOWN), TURN RIGHT INTO ALUMINA ALLEE, 100 METRES AWAY FROM	
	DOLLAR DRIVE, ROUTE.	GH I ACROSS ALUMINA ALLEE, OFF LOADING AT AMALGAMA TURN RIGHT AND LEFT INTO BULLION BOULEVARD AND TU	ATED, E RN LEF	NGINE GARAGE, IKHWEZI DEPORT BELL, SHELL GARAGE, ZCBF, I INTO TAXI RANK RICHARDSBAY, AND RETURN ALONG THE SAME	
12.5	2207YW2207XJ0	0050650 - ESIKHAWINI TO EMPANGENI RAIL			
	DEPART ESIKHAWINI RANK, TURN LEFT INTO MTHOMBONI ROAD, CARRY STRAIGHT INTO D1567, TURN RIGHT INTO N2 (FREEWAY), TURN LEFT INTO R34 (JOHN ROSS PARKWAY), STRAIGHT INTO TANNER ROAD, OFF LOADING AT KENTUCKY, POST OFFICE, EMRICMOTORS AND TURN LEFT INTO B RANK, OFF LOADING THEN TURN INTO MAIN ROAD, TURN LEFT AND RIGHT GRANTHAM HIGHWAY, BACK INTO R34, TURN RIGHT INTO MAXWELL STREET, THEN LEFT INTO LOT 63 TAXI RANK, TURN RIGHT INTO N2 (NGOYA X ROADS) STRAIGHT TO EMPANGNI CIRCLE, LEFT INTO TANNER ROAD, THEN RIGHT INTO B-RANK, TURN RIGHT INTO TANNER ROAD, TURN LEFT INTO MAXWELL STREET, LEFT INTO TANNER ROAD, THEN RIGHT INTO B-RANK, TURN RIGHT INTO TANNER ROAD, TURN LEFT INTO MAXWELL STREET, LEFT INTO TANNER ROAD, THEN RIGHT INTO B-RANK, TURN RIGHT INTO TANNER ROAD, TURN LEFT INTO MAXWELL STREET, LEFT INTO LOT 63. TAXI RANK EMPANGENI AND RETURN ALONG THE SAME ROUTE.				
12.6	2207YW2207XJ0	0050657 - ESIKHAWINI (PORT DUNFORD) TO EMPANGENI			
	DEPART ESIKHAWINI RANK TO PORT DUNFORD, ALONG D537 TO KWAMOLI TEA ROOM AND TURN BACK ALONG D537, TURN LEFT INTO D1597, STRAIGHT TO MASONGO X ROADS, TURN LEFT INTO MDLEBE MPUMA, RIGHT INTO MELONI (P106), CARRY STRAIGHT DOWNTHE B10 (P106), PAST MADLANKAL, TURN LEFT INTO R34 (JOHN ROSS PARKWAY), TURN LEFT INTO TANNER ROAD, OFFLOADING AT KENTUCKY, POST OFFICE, EMRIC MOTORS, LEFT INTO B-RANK, BACK INTO MAIN ROAD, LEFT AND RIGHT INTO GRANTAM HIGHWAY, TURN RIGHT INTO MAXWELL STREET, THEN LEFT INTO LOT 63 TAXI RANK EMPANGNI, AND RETURN ALONG THE SAME ROUTE.				
12.7	2207YW21004R1	0050659 - ESIKHAWINI TO DURBAN			
	ROAD, TURN LE		T, OFF	EEWAY, CARRY ON STRAIGHT AND TURN RIGHT INTO ARGYLE LOADING AT DURBAN STATION, CARRY STRAIGHT TO MARKET ME ROUTE.	



2		transport Department: Transport Province of KwaZulu-Natal		GAZETTE LGKZNG38-2022-DEC REGION: ALL
1)	Application Nun	nber: APP0147342	2)	Gazette Number: LGKZNG38-2022-DEC
3)	Applicant: TW S ID NO. 53040153 Association: BA		4)	Applicant Address: P O BOX 55 BABANANGO 3850
5)	Existing Licence ID NO. NOT APP	• Holder: NOT APPLICABLE LICABLE	6)	Existing Licence Holder Address: NOT APPLICABLE
7)	Type of applicat	ion: NEW OPERATING LICENCE	8)	Operating Licence Number: LGKZN0803001109
9)	Vehicle Type: M	INIBUS	10)	1 X 15 (SEATED) + 0 (STANDING)
11)	Region: ZULULA	ND		
12.1	FROM BABANAN BALFOUR TO TH WILLIGH STREE	IE JUNCTION WITH N11 WITH THE N3 COMING IN PAST HE T, TO PLEIN STREET RANK AND RETURN ALONG THE SAM	IDELBER	RECHT JOINING THE N11 NORTH, VOLKRUST, STANDERTON, 3,M2 OFF-RAMP TO HARROW ROAD, ANDERSON STREET, VON 1 IN THE RESERVE DIRECTION.
12.2	FROM BABANAN N11 TO VOLKSR	UST TO R23 ALONG R23 INTO N3, BYPASS HEIDELBERG 1		ALONG THE R34, BYPASS UTRECHT, NEWCASTLE, RIGHT INTO THE HARROW ROAD, TO BREE STREET, TO PLEIN STREET TAXI RANK
12.3	N11 TO VOLKSRUST TO R23 ALONG R23 INTO N3, BYPASS HEIDELBERG TO M2 TO HARROW ROAD, TO BREE STREET, TO PLEIN STREET TAXI RANK AND RETURN ALONG THE SAME ROUTE.			

	De Tr	ransport epartment: ansport rovince of KwaZulu-Natal		GAZETTE LGKZNG38-2022-DEC REGION: ALL
1)	Application Number	r: APP0147345	2)	Gazette Number: LGKZNG38-2022-DEC
3)	Applicant: PN NDLA ID NO. 93032759730 Association: IKHWE		4)	Applicant Address: P O BOX 520 PONGOLA 3170
5)	Existing Licence Ho ID NO. 59102454120	older: MJ NDLANGAMANDLA 80	6)	Existing Licence Holder Address: PO BOX 520 PHONGOLA
				3170
7)	Type of application:	NORMAL TRANSFER	8)	Operating Licence Number: LGKZN0803001290
9)	Vehicle Type: MINIE	BUS	10)	1 X 15 (SEATED) + 0 (STANDING)
11)	Region: ZULULAND			
12.1	2100HB2100HB00052	2390 - PONGOLA TO ONVERWACHT		
	FROM PONGOLA TA	XI RANK, TURN LEFT JOIN NAUDE STREET, TURN F	RIGHT TO ON	VERWACHT AND RETURN.
12.2	2100HB2100HB00052	2391 - PONGOLA TO PONGOLA SUGAR MILL		
	FROM PONGOLA TA	XI RANK, TURN LEFT JOIN N2, PROCEED AND TURI	N RIGHT TO F	PONGOLA SUGAR MILL AND RETURN.
12.3	2100HB2100HB00052	2392 - PONGOLA TO KWANGWANASE		
	TURN LEFT JOIN N2,	PROCEED TO INKONKONI CROSSING (JÓZINI TUR	N OFF), TURI) TO GOLELA BOARDER POST AND RETURN TO THE CROSSING, N LEFT JOINING JOZINI ROAD AND PROCEED TO JOZINI TOWN, ROCEED INTO KWANGANASE TAXI RANK AND RETURN.
12.4	2100HB22076I100523	393 - PONGOLA TO NONGOMA		
		XI RANK, TURN LEFT INTO N2 AND RIGHT INTO R66 NDI CITY COMPLEX TAXI RANK AND RETURN.	6, PROCEED 1	TO MAGUDU TOWN AND PROCEED TO NONGOMA TOWN AND
12.5	2100HB2100M110052	2394 - PONGOLA TO VRYHEID		
		NINTO CHURCH STREET IN VRYHEID, TURN RIGHT		MAGUDU TOWN AND TURN RIGHT TO R60 AND PROCEED TO IMME STREET, TURN LEFT INTO UTRECHT STREET AND PROCEED
12.6	2100HB2100F510052	396 - PONGOLA TO NEWCASTLE		
	PAULPIETTERSBUR	XI RANK, TURN RIGHT INTO N2, PROCEED AND TU G, MPEVANE, BLOEDRIVER, TURN RIGHT INTO R34 T INTO NEWCASTLE TAXI RANK AND RETURN.		I COMMONDALE ROAD, TURN LEFT INTO R33 TO AND TURN LEFT TO UTRECHT, JOIN MADADENI ROAD, PROCEED
12.7	2100HB2100H310052	397 - PONGOLA TO PIETERMARITZBURG		
	BLOODRIVER, DUND N3, PROCEED TO ES	EE, JOIN R68 AND PROCEED TO N11, TURN LEFT I	NTO FIRST R JRN OFF TO (URN LEFT INTO R33, TO PAULPIETTERSBURG, VRYHEID, OBOTS AND PROCEED, TURN RIGHT INTO R74, TURN LEFT INTO GREYTOWN ROAD, TURN RIGHT TO THE FIRST ROBOTS INTO
12.8	2207WK2100HB0005	2389 - NCONTSHANE TO PONGOLA.		
		TAXI RANK B TURN RIGHT TO P343, PROCEED TO (LA TAXI RANK AND RETURN.	ONVERWACH	IT ROAD, AND TURN RIGHT PROCEED TO NAUDE STREET; TURN
12.9	2100HB2100HB00052	2398 - PONGOLA TO PIET RETIEF.		
		XI RANK, TURN RIGHT INTO N2, PROCEED TO PIET		

		transport Department: Transport Province of KwaZulu-Natal		GAZETTE LGKZNG38-2022-DEC REGION: ALL
1)	Application Nun Applicant: TD N	nber: APP0147399	2)	Gazette Number: LGKZNG38-2022-DEC Applicant Address:
3) 5)	ID NO. 68041006 Association: MU	642080 JSGRAVE TAXI ASSOCIATION (M&M) e Holder: TD NKALA	4) 6)	1032 WESTRICH WEST 4037 Existing Licence Holder Address: 1032 WESTRICH RD NEWLANDS WEST, DURBAN KWAZULU-NATAL
	Town of a well and			4037
7) 9)	Vehicle Type: M	i ion: DECEASED TRANSFER INIBUS	8) 10)	Operating Licence Number: LGKZN1303001402 1 X 15 (SEATED) + 0 (STANDING)
11)	Region: DURBA		,	
12.1	PICK UP AND DF KWAMASHU TAX PROCEED INTO OFF, THEN TURI FLORIDA ROAD. ROAD NORTH P	ROP OFF ALONG SMITH STREET, THEN TURN RIGHT IN KI RANK, TEACHERS CENTRE, DURBAN RAILWAY STAT ALBERT STREET PROCEED INTO (R102) UMNGENI RO/ N LEFT INTO KENT ROAD, PICK UP DROP AT GAME CIT PICK UP AND DROP OFF EN-ROUTE, THEN TURN LEFT	TÒ FIELD STF ION, GAME CI AD, PICK UP A Y PROCEED II TINTO MUSGF NTRE AND AL	TURN LEFT INTO GARDNER STREET, TURN INTO SMITH STREET, RET, PICK UP ALL COMMUTERS INTENDED TO BE CONVEYED TO TY AND ALL THE WAY TO MORNINGSIDE AND BEREA AREAS. THEN ND DROP OFF AT DURBAN RAILWAY STATION, PICK UP AND DROP NTO FIRST AVENUE, THEN MITCHELL CIRCLE, PROCEED INTO RAVE CENTRE, PROCEED AND TURN LEFT INTO (M13) BEREA ONG BEREA ROAD. PROCEED INTO WEST STREET ONLY AXI RANK 115.
12.2	FROM TAXI RAN SYDNEY ROAD, UP AND DROP C ROAD, PICK UP OR RANKING ON SUPPLIED TO B PRIVATE PROPE BOARD), TURN I UMBILO ROAD, TI TURN CROAD, TI TURN LEFT INTC TURN RIGHT INT LOADING ONLY, "ALTERNATIVEF PICK UP AND DF AUGUSTINE HO DROP OFF FROI	PICK UP AND DROP OFF, THEN RIGHT INTO (M11) MOC OFF AT DAVENPORT CENTRE, THEN PROCEED AND TU AND DROP OFF, THEN TURN LEFT INTO CLARK ROAD, N PRIVATE PROPERTY IS NOT PERMITTED WITHOUT TH CARD), TURN RIGTH INTO ENTABENI HOSPITAL TO PIC ERTY IS NOT PERMITTED WITHOUT THE WRITTEN PERI LEFT INTO SOUTH RIDGE ROAD, RIGHT INTO CLARK R RIGHT INTO BEREA ROAD, PROCEED TO AND ALONG V ET INTO TAXI RANK 115.4.1.1. ALTERNATIVE RETURN JRN RIGHT INTO CLARK ROAD, TURN RIGHT INTO CHE NCDONALD ROAD, PICK UP AND DROP OFF, LEFT INTO TURN LEFT INTO ALIWAL STREET, LEFT INTO THE TO MOORE ROAD, PICK UP AND DROP OFF, LEFT INTO TURN LEFT INTO ALIWAL STREET, LEFT INTO PINE ST ROM APPROVED TAXI RANK 115 IN PINE STREET PROV ROP OFF AT BUXTON CENTRE (GLENWOOD VILLAGE) T SPITAL, THEN TURN RIGHT INTO CLARK ROAD, LEFT IN M ENTABENI HOSPITAL AND PROCEED AS PER ROUTE	IRE RÓAD, PIL RN RIGHT INT PICK UP AND HE WRITTEN F WISSION OF T OAD, LEFT INT VEST STREET I ROUTEFROM LMSFORD RC UMBILO ROAI MEDILO ROAI MEDILO ROAI CEED TILL MO HEN TURN LE ITO SOUTH RI TO SOUTH RI 4.1. ALL THE	TURN RIGHT INTO SMITH STREET TO PICK UP, THEN LEFT TO CK UP AND DROP OFF, THEN TURN LEFT INTO BRAND ROAD, PICK O MCDONALD ROAD, THEN TURN RIGHT INTO CHELMSFORD DROP OFF, THEN TURN LEFT INTO SOUTH RIDGE ROAD (ENTRY PERMISSION OF THE LANDLORD, A COPY OF WHICH MUST BE IOP OFF FROM ENTABENI HOSPITAL (ENTRY OR RANKING ON HE LANDLORD, A COPY OF WHICH MUST BE SUPPLIED TO THE TO CHELMSFORD ROAD, RIGHT INTO MOORE ROAD, LEFT INTO CHELMSFORD ROAD, RIGHT INTO MOORE ROAD, LEFT INTO , OFF-LOADING ONLY, TURN LEFT INTO ALIWAL STREET, LEFT A ENTABENI HOSPITAL PICK UP AND TURN LEFT INTO SOUTH AD, TO PICK UP AT ST AUGUSTINE HOSPITAL AND EN-ROUTE ND ROAD TO PICK UP AND DROP OFF AT DAVENPORT CENTRE, D, RIGHT INTO BEREA ROAD, PROCEED TO WEST STREET, OFF- I RANK 115."4.2CITY TO TOLLGATE (GLENWOOD & BEREA): IORE AS PER ROUTE 4.1 THEN PROCEED ALONG MOORE ROAD, FT INTO CHELMSFORD ROAD, PICK UP AND DROP OFF AT ST IDGE ROAD, RIGHT INTO ENTABENI HOSPITAL TO PICK UP AND WAY TO UMBILO ROAD, PICK UP AND DROP OFF, TURN RIGHT LIWAL STREET, TURN LEFT INTO PINE STREET AND PROCEED TO
12.3	21004R2206LW0	0049337 - CITY TO MITCHELL PARK (MORNINGSIDE & B	EREA):	
	ALBERT STREET PICK UP AND DF FLORIDA ROAD, MUSGRAVE CEN GARDENS ROAD STREET AND DF	I PROCEED INTO (R102) UMGENI ROAD, PICK UP AND I ROP OFF AT GAME CITY, PROCEED LEFT INTO 1ST AVE PICK UP AND DROP OFF EN-ROUTE, THEN TURN LEFT ITRE, PROCEED AND TURN LEFT INTO (M13) BEREA RO D, TURN LEFT INTO (M13), BEREA ROAD, PICK UP AND I ROPPING OFF ONLY UP TO ALIWAL STREET, LEFT INTO	DROP OFF AT NUE, RIGHT I INTO MUSGF DAD NORTH, I DROP OFF AT ALIWAL STRI	T INTO SMITH STREET THEN RIGHT INTO FIELD STREET, INTO DURBAN RAILWAY STATION, THEN TURN LEFT INTO KENT ROAD, NTO OSBORNE ROAD TO MITCHELL CIRCLE, PROCEED INTO AVE ROAD, PICK UP AND DROP OFF ALONG THE ROUTE AND AT PICK UP AND DROP OFF, THEN TURN RIGHT INTO BOTANIC BEREA CENTRE AND ALONG BEREA ROAD, PROCEED INTO WEST EET, LEFT INTO PINE STREET TO THE STARTING POINT, RANK 115.
12.4		0049338 - 3(I), CITY TO KENSINGTON HEIGHTS (MORNII		
	PROCEED INTO WINDERMERE F UP AND DROP C AND BURNMAN BURNMAN DRIV VIEW ROAD AND	ALBERT STREET, THEN PROCEED RIGHT INTO 1ST AV ROAD, PICK UP AND DROP OFF, LEFT INTO GOODWIN D DFF, THEN TURN LEFT INTO (R102) UMGENI ROAD, THE DRIVE, LEFT INTO GOODWILL DRIVE, THEN RIGHT INT E TO KENSINGTON HEIGHTS, PICK UP AND DROP OFF,	ÉNUE, PICK U RIVE, RIGHT N TURN LEFT O TREMATON THEN TURN G THE SAME	T INTO SMITH STREET, THEN RIGHT INTO FIELD STREET, THEN IP AND DROP OFF, PROCEED TO MITCHEL CIRCLE, RIGHT.INTO INTO BURNMAN DRIVE, PROCEED INTO ST. MATHI.AS ROAD, PICK INTO SALISBURY ROAD, THEN RIGHT INTO ST. MATHIAS ROAD N DRIVE, PICK UP AND DROP OFF, THEN TURN RIGHT INTO LEFT INTO NORTHRIDGE ROAD, THEN TURN LEFT INTO VALLEY ROUTE BACK TO CITY TILL EPSOM ROAD RIGHT INTO UMGENI RANK 115.
	3. (II) CITY TO KE	ENSTNGTON HETGHTS (VIA STAMFORD HILL ROAD).		
	DROP OFF ALON DROP OFF AT LI TURN RIGHT INT	NG THE WAY AND THEN PROCEED INTO PERCY OSBOFICENSING OFFICE BUREAU AND THE PROCEED AND TU	RNE ROAD, PI JRN LEFT INT E WAY TO KE	ENUE, THEN INTO STAMFORD HILL ROAD AND THEN PICK UP AND CK UP AN DROP OFF THEN CROSS GOBLE ROAD, PICK UP AND O ARNERLEY ROAD AND TURN LEFT INTO WINDERMERE ROAD, INSINGTON HEIGHTS AND OPERATE AS PER ROUTE 3. (I) ALL THE OUTE (1) TO CITY.
12.5	FROM RANK 115 COMMUTERS IN ALONG BEREA F PROCEED. THEI UP AND DROP C INTO WINDERMI RIGHT INTO KEN UMNGENI), PRO	ITENDED TO BE CONVEYED TO BEREA ROAD AND BER ROAD, THEN TURN RIGHT TO ESSENWOOD ROAD, PICH N RIGHT INTO ST THOMAS ROAD, PICK UP AND DROP (OFF ALONG THE WAY TILL MITCHELL PARK, THEN TURN ERE ROAD TO MITCHELL CIRCLE AND PICK UP AND DR TI ROAD, PICK UP AND DROP OFF AT GAME CITY, THEI	EA CENTRE T (UP AND DRO OFF, THEN TU N RIGHT INTO OP OFF THEN N TURN RIGH DINER STREE	TINTO SMITH STREET, PICK UP ALONG SMITH STREET ALL HEN PROCEED TO (M13), BEREA ROAD, PICK UP AND DROP OFF DP OFF AT MUSGRAVE CENTRE, PICK UP AND DROP OFF AND RN LEFT INTO MUSGRAVE ROAD AND PROCEED AND THEN PICK FLORIDA ROAD, PICK UP AND DROP OFF AND PROCEED RIGHT U LEFT INTO OSBORNE ROAD, LEFT INTO 1ST AVENUE, THEN T INTO (R102), UMNGENI ROAD, (NO PICKING UP ALONG ET THEN TURN LEFT INTO WEST STREET, DROP OFF ONLY AND NT RANK115.

		transport Department: Transport Province of KwaZulu-Natal		GAZETTE LGKZNG38-2022-DEC REGION: ALL
1)	Application Nun	nber: APP0147419	2)	Gazette Number: LGKZNG38-2022-DEC
3)	Applicant: SS M ID NO. 62072350 Association: BL		4)	Applicant Address: 108 GARCIN PLACE BRIGHTON BEACH 4052
5)	Existing Licence ID NO. NOT APP	e Holder: NOT APPLICABLE PLICABLE	6)	Existing Licence Holder Address: NOT APPLICABLE
7)	Type of applicat	tion: INCREASE IN CARRYING CAPACITY AND COV	8)	Operating Licence Number: LGKZN1303001577
9)	Vehicle Type: M	IIDIBUS	10)	1 X 22 (SEATED) + 0 (STANDING)
11)	Region: DURBA	N CENTRAL		
12.1		IS122934 - CLAIRWOOD RANK 93 TO DURBAN VIA BACUS ROND MAYDON WHARF ROAD	OAD, AC	HARY ROAD, FLOWER ROAD, EDWIN SWALES, BRIGHTON ROAD,
12.2		IS122965 - CLAIRWOOD RANK 93 TO DURBAN VIA SOUTH CO DUSE ROAD, ARMY BASE, UMBILO, KING EDWARD AND DAL		DAD, BLUFF ROAD, BRIGHTON ROAD, GRAYS NN ROAD, MARINE
12.3		IS122996 - CLAIRWOOD RANK 93 TO DURBAN VIA BACUS ROND MAYDON WHARF ROAD	OAD, AC	HARY ROAD, FLOWER ROAD, EDWIN SWALES, BRIGHTON ROAD,
12.4		IS123058 - RANK 93 JACOBS ROAD TO DURBAN VIA SOUTH OAD, ARMY BASE AND SOUTHERN FREEWAY	COAST	ROAD, BRIGHTON ROAD, GRAYS INN ROAD, MARINE DRIVE,
12.5	KZNNRCBC601N	IS123089 - CLAIRWOOD RANK 93 TO DURBAN VIA BACUS RO	OAD	
		IS ROAD TO DURBAN VIA BACUS ROAD, ACHARY ROAD, FLO ITAL, SYDNEY ROAD AND DALTON	OWER R	DAD, EDWIN SWALES, BRIGHTON ROAD, BRIGHTON BEACH, KING
12.6	KZNNRCBC601N	IS123120 - RANK 93 JACOBS ROAD TO DURBAN VIA BACUS	ROAD, A	CHARY ROAD, FLOWER ROAD AND EDWIN ROAD
12.7		IS123151 - RANK 93 JACOBS ROAD TO DURBAN VIA SOUTH DUSE ROAD, ARMY BASE AND MAYDON WHARF ROAD	COAST	ROAD, BLUFF ROAD, BIRGHTON ROAD, GRAYS INN ROAD, MARINE
12.8				ROAD, BLUFF ROAD, BRIGHTON ROAD, GRAYS INN ROAD, PARSON ROAD, STOT ROAD, BLUFF ROAD AND SOUTHERN FREEWAY
12.9				ROAD, BLUFF ROAD, BRIGHTON ROAD, GRAYS INN ROAD, PARSON / ROAD, STOT ROAD, UMBILO ROAD, KING EDWARD HOSPITAL AND
12.10		IS123244 - RANK 93 JACOBS ROAD TO DURBAN VIA SOUTH DAD, OLD MISSION ROAD, BLUFF ROAD, LIGHTHOUSE, ISLAM		ROAD, BLUFF ROAD, BRIGHTON ROAD, GRAYS INN ROAD, PARSON ROAD, BLUFF ROAD AND MAYDON WHARF ROAD
12.11		NS123275 - CLAIRWOOD RANK 93 TO DURBAN VIA BACUS RO SOUTHERN FREEWAY	OAD, AC	HARY ROAD, FLOWER ROAD, EDWI SWALES, BRIGHTON ROAD,
12.12		NS123306 - CLAIRWOOD RANK 93 TO DURBAN VIA BACUS RO MAYDON WARF ROAD	OAD, AC	HARY ROAD, FLOWER ROAD, EDWIN SWALES, BRIGHTON ROAD,
12.13		IS123337 - FROM CLAIRWOOD TAXI RANK 93 TO APPROVED WALES, BRIGHTON ROAD, FYNNLAND, SOUTHERN FREEW/		ANK IN DURBAN VIA BUCAS ROAD, ARCHARY ROAD, FLOWER
12.14		IS123523 - CLARWOOD RANK 93 TO DURBAN VIA BACUS RC /DNEY ROAD,KING EDWARD AND DALTON.	DAD, ACH	IARY ROAD, FLOWER ROAD, EDWIN SWALES, RIGHTON ROAD,

		transport		GAZETTE		
2		Department:		LGKZNG38-2022-DEC		
4		Transport Province of KwaZulu-Natal		REGION: ALL		
1)	Application Nur	nber: APP0147436	2)	Gazette Number: LGKZNG38-2022-DEC		
3)	Applicant: SS B ID NO. 62071555 Association: NO		4)	Applicant Address: P O BOX 78019 EMPANGENI		
5)	Existing Licenc ID NO. NOT APF	e Holder: NOT APPLICABLE PLICABLE	6)	3880 Existing Licence Holder Address: NOT APPLICABLE		
7)	Type of applicat	tion: NEW OPERATING LICENCE	8)	Operating Licence Number: LGKZN0703000948		
9)	Vehicle Type: M	INIBUS	10)	1 X 15 (SEATED) + 0 (STANDING)		
11)	Region: KING C	ETSHWAYO				
12.1	2207XF2207W300052136 - NGWELEZANE TO RICHARDSBAY FROM NGWELEZANE INTO NGWELEZANE ROAD LEFT INTO TANNER AND RIGHT INTO MAIN ROAD R34 (JOHN ROSS HIGHWAY) TURN LEFT INTO GELEIRGANG AND TURN INTO ALLUMINA ALLE TO CHACKLINE TURN RIGHT INTO GUIDEN GRACHT TURN LEFT INTO BULLION BOULAVARD TURN LEFT OR RIGHT INTO CBD AND RETURN PROCEED TO JOHN ROSS HIGHWAY BY KRUGER RAND AND TURN RIGHT INTO R34 (MTUBA ROAD) TURN RIGHT ALKAN STRAND (BEACHES) AND RETURN.					
12.2		0052138 - CHARTER: FROM NGWELEZANE TAXI R ENGERS EN ROUTE.	ANK TO POINT WIT	HIN THE PROVINCE OF KZN ONLY. NO PICKING UP OR SETTING		
12.3	2207XF2207XE00057777 - NGWELEZANE TO NDABAYAKHE FROM NGWELEZANE INTO NGWELEZANE ROAD TURN RIGHT INTO (OLD N2) R102 TURN RIGHT INTO D1557 AND RETURN OR PROCEED TO NGWELEZANE HOSPITAL.					
12.4	2207XF2207XF00057778 - NGWELEZANE TO NQUTSHINI FROM NGWELEZANE INTO NGWELEZANE INTO THANDUYISE DRIVE OR MANGOSUTHU HIGHWAY TURN LEFT INTO D1557 AND RETURN (IF MANGOSUTHU HIGHWAY TURN RIGHT).					
12.5	2207XF2207UI00057779 - NGWELEZANE TO MATSHANA FROM NGWELEZANE INTO AMANGWE HIGHWAY PROCEED TO D880 AND RETURN OR TURN LEFT INTO MADLEBE ROAD AND RETURN.					
12.6						
	FROM APPROVED TAXI RANK IN NGWELEZANE BY NGWELEZANE ROAD PICK UP AND DROP OF LEFT INTO INKANYAMBA DRIVE AT UMHLATHUZE VILLAGE PICK AND DROP LEFT INTO INQE AVENUE PICK AND DROP LEFT INTO INKANYAMBA DRIVE TURN RIGHT INTO MR166 WESTERN BYPASS PICK AND DROP TURN RIGHT INTO R34 ESHOWE ROAD TURN LEFT INTO MAXWELL STREET DROP OFF TURN RIGHT INTO MR166 WESTERN BYPASS PICK INTO WEIGHTMAN AVENUE PICK AND DROP TURN LEFT INTO APOLO AVE PICK AND DROP TO PRESIDENT SWART AND RETURN.					
12.7	2207XF2207XJ00181463 - ALTERNATIVE.					
	FROM NGWELEZANE ROAD LEFT INTO INKANYAMBA DRIVE PICK AND DROP LEFT INTO INQE AVENUE AT UMHLATHUZE VILLAGE PICK AND DROP TURN RIGHT INTO INKANYAMBA DRIVE PICK AND DRIVE TURN LEFT INTO NGWELEZANE ROAD PICK AND DROP TURN LEFT INTO TANNER ROAD TURN RIGHT INTO APPROVED TAXI RANK AND RETURN.					
12.8	2207XF2207XJ00 ALTERNATIVE	0181464 - NGWELEZANE TO EMPANGENI AND EM	PANGENI RAIL			
				RN LEFT INTO PRESIDENT SWART PICK UP AND DROP TURN ELL STREET PICK AND DROP TURN LEFT INTO LOT 63 DROP OFF		
12.9	2207XF2207XJ00 ALTERNATIVE.	0181465 - NGWELEZANE TO EMPANGENI AND EM	PANGENI RAIL			
	HOSPITAL ROAD		ET PICK AND DROP	IRN LEFT INTO PAUL AVENUE PICK AND DROP TURN LEFT INTO TURN RIGHT INTO COMMERCIAL ROAD PICK AND DROP TURN		
12.10	2207XF220BBU0	0181466 - NGWELEZANE TO ISIGISI.				
		ED TAXI RANK IN NGWELEZANE LEFT INTO EMAN D PICK AND DROP TURN LEFT INTO MADLEBE RO		URN LEFT MAKHOSONKE ROAD PICK AND DROP TURN RIGHT P TO ISIGISI AND RETURN.		
12.11	2207XF2207XJ00052134 - NGWELEZANE TO EMPANGENI AND EMPANGENI RAIL FROM NGWELEZANE INTO NGWELEZANE TO EMPANGENI AND EMPANGENI RAIL FROM NGWELEZANE INTO NGWELEZANE ROAD TURN LEFT INTO TANNER ROAD AND TURN RIGHT INTO RANK B AND RETURN OR PROCEED TO TANNER ROAD AND TURN RIGHT THEN TURN LEFT INTO MAIN ROAD(ESHOWE ROAD) AND LEFT INTO FRANK BULL AND RIGHT INTO OLD MAIN ROAD, TURN RIGHT OXLAND ROAD TO MAXWELL ROAD AND TURN LEFT INTO LOT 63 OR PROCEED TO COMMERCIAL ROAD AND TURN RIGHT THEN LEFT INTO UNION STREET TO NPA (WAR MEMORIAL HOSPITAL) AND LEFT INTO UKHULA STREET TURN RIGHT INTO BYELA STREET AND LEFT INTO MAXWELL STREET AND TURN LEFT INTO SMITH STREET AND RIGHT TO COMMERCIAL ROAD OR TURN LEFT FROM NGWELEZANE INTO WESTERN BYPASS MR 166 (MELMOTH ROAD) AND PROCEED TO UKHULA STREET OR TURN RIGHT INTO MAIN ROAD R34 (ESHOWE ROAD) AND TURN LEFT INTO MAXWELL STREET AND RETURN OR FROM NGWELEZANE ROAD TURN LEFT INTO DUNFORD ROAD AND TURN LEFT INTO GEMIN ROAD AND LEFT INTO SIGMA CRESCENT PROCEED TO GEMIN ROAD TURN LEFT TO DUNFORD ROAD AND TURN LEFT INTO GEMIN ROAD AND LEFT INTO SIGMA CRESCENT PROCEED TO GEMIN ROAD TURN LEFT TO DUNFORD ROAD AND TURN DESTERN ROAD OR TURN LEFT INTO PRESIDENT SWART TURN RIGHT INTO DUNFORD ROAD AND TURN SWART AND LEFT INTO MAIN ROAD OR TURN LEFT INTO PRESIDENT SWART AND LEFT INTO DUNFORD ROAD AND TURN SWART AND LEFT INTO MAIN ROAD OR TURN LEFT INTO PRESIDENT SWART AND LEFT INTO DUNFORD ROAD AND TURN KENT INTO MAIN					
12.12		0052135 - NGWELEZANE TO KWADLANGWEZWA ZANE INTO NGWELEZANE ROAD TURN RIGHT INT	TO (OLD N3) R102 T	URN RIGHT INTO UNIVERSITY PARK AND RETURN.		

	transport Department: Transport Province of KwaZulu-Natal		GAZETTE LGKZNG38-2022-DEC REGION: ALL	
1)	Application Number: APP0147666	2)	Gazette Number: LGKZNG38-2022-DEC	
3)	Applicant: DEVENDRANATH S ID NO. 7109075009086 Association: UMHLANGA ROCKS DURBAN NORTH TAXI ASSOCIATION	4)	Applicant Address: PO BOX73 HYPER BY SEA 4053	
5)	Existing Licence Holder: NOT APPLICABLE ID NO. NOT APPLICABLE	6)	Existing Licence Holder Address: NOT APPLICABLE	
7)	Type of application: NEW OPERATING LICENCE	8)	Operating Licence Number: LGKZN1403000416	
9)	Vehicle Type: MINIBUS TAXI	10)	1 X 9-16 (SEATED) + 0 (STANDING)	
11)	Region: GREATER NORTH			
12.1	2206U82206LS00054238 - CENTENARY ROAD TO UMHLANGA ROCKS FROM TAXI RANK ON MARKET ROAD, LEFT INTO ALICE STREET, INTO OLD FORT ROAD, LEFT INTO NMR AVENUE, LEFT INTO STANGER STREET INTO M4, INTO NORTHWAY, RIGHT INTO BEACHWAY, LEFT INTO KENSINGTON DRIVE, INTO NEWPORT AVENUE, INTO WILLIAM CAMPBELL DRIVE, LEFT INTO ADDISON DRIVE, AND CONTINUE TO UMHLANGA ROCKS DRIVE. RETURN ALONG ADDISON DRIVE , RIGHT INTO WILLIAM CAMPBELL DRIVE , INTO NEWPORT AVENUE , INTO KENSINGTON DRIVE , RIGHT INTO MARGARET MAYTOM AVENUE AND PROCEED TO UMHLANGA ROCKS DRIVE AND RETURN TO APPROVED RANK.			
12.2	2206LS2206LS00054240 - REDHILL TO LA LUCIA FROM AN APPROVED TAXI RANK ON BLACKBURN ROAD (RED HILL) ALONG BLACKBURN ROAD, INTO NORTHWAY, LEFT INTO BEACHWAY, LEFT INTO KENSINGTON DRIVE, INTO NEWPORT AVENUE, RIGHT INTO AUBREY DRIVE, LEFT INTO DAVID AVENUE, LEFT INTO BREAMER AVENUE, RIGHT INTO ARMSTRONG AVENUE, AND PROCEED TO LA-LUCIA RANK, OPPOSITE LA-LUCIA MALL FROM LA-LUCIA TAXI RANK INTO ARMSTRONG AVENUE RIGHT IN WILLIAM CAMPBELL DRIVE, LEFT INTO ADDISON DRIVE LEFT INTO UMHLANGA ROCKS DRIVE, LEFT INTO NORTHWAY, INTO N.M.R AVENUE RIGHT IN WILLIAM CAMPBELL MANSFIELD ROAD, RIGHT INTO MARKET ROAD AND PROCEED TO RANK ON MARKET ROAD, RETURN ROUTE SAME AS 1.			
12.3	2206LS2206LS00054243 - 3. UMHLANGA ROCKS TO DURBAN CBD. INTO TANAGER RIGHT INTO LAGOON DRIVE, RIGHT INTO LIGHTHOUSE ROAD RIGHT INTO UMHLANGA ROCKS DRIVE, LEFT INTO ADDISON DRIVE, PROCEED TO LA-LUCIA TAXI RANK, FROM LA LUCIA TAXI RANK INTO ARMSTRONG AVENUE, LEFT INTO WILLIAM CAMPBELL DRIVE, INTO NEWPORT AVENUE, INTO KENSINGTON DRIVE, RIGHT INTO BEACH WAY, LEFT INTO NORTHWAY, INTO N.M.R AVENUE, INTO WALNUT ROAD, RIGHT INTO ORDINANCE ROAD, INTO LEOPOLD STREET, RIGHT INTO WARWICK AVENUE, INTO MARKET ROAD AND PROCEED TO THE RANK ON CENTENARY ROAD AND RETURN ALONG THE SAME ROUTE.			
12.4	2206LS2206LS00054244 - 4. UMHLANGA VIA LA LUCIA TO DURBAN CB	D.		
	INTO TANAGER WAY, RIGHT INTO LAGOON DRIVE, RIGHT INTO LIGHTHOUSE ROAD, RIGHT INTO UMHLANGA ROCKS DRIVE, LEFT INTO ADDISON DRIVE, LEFT INTO WILLIAM CAMPBELL DRIVE, RIGHT INTO ARMSTRONG AVENUE AND PROCEED TO LA LUCIA TAXI RANK, BACK INTO ARMSTRONG AVENUE AND PROCEED TO LA LUCIA TAXI RANK, BACK INTO ARMSTONG AVENUE, LEFT INTO BREAMAR AVENUE, RIGHT INTO DAVID AVENUE, RIGHT INTO AUBREY DRIVE, LEFT INTO NEWPORT AVENUE, INTO KENSINGTON DRIVE, RIGHT INTO BEACHWAY, RIGHT INTO NORTHWAY, INTO BLACKBURN ROAD, AND LEFT INTO NORTHCOAST ROAD INTO UMGENI ROAD, RIGHT INTO LEOPOLD STREET, RIGHT INTO WARWICK AVENUE AND PROCEED TO THE RANK IN CENTENARY ROAD.			

		transport Department: Transport Province of KwaZulu-Natal		GAZETTE LGKZNG38-2022-DEC REGION: ALL
1)	Application Nun	nber: APP0147668	2)	Gazette Number: LGKZNG38-2022-DEC
3)	Applicant: IS ME ID NO. 85070156 Association: NC	33080	4)	Applicant Address: 1806 TSAKANE MBELE STREET LADYSMITH 3370
5)	Existing Licence ID NO. NOT APP	• Holder: NOT APPLICABLE LICABLE	6)	Existing Licence Holder Address: NOT APPLICABLE
7)	Type of applicat	ion: NEW OPERATING LICENCE	8)	Operating Licence Number: NOTAVAILABLE
9) 11)	Vehicle Type: M Region: UTHUK		10)	1 X 0-8 (SEATED) + 0 (STANDING)
12.1	KZPRERC2893952 - STARTING POINT IS 1806 MBHELE STREET, TSAKANE AND DESTINATION POINT IS WITHIN THE RADUIS OF 50KM (FIFTY KILOMETERS) AROUND LADYSMITH.			

		transport Department: Transport Province of KwaZulu-Natal		GAZETTE LGKZNG38-2022-DEC REGION: ALL
1)	Application Nun	nber: APP0147692	2)	Gazette Number: LGKZNG38-2022-DEC
3)	Applicant: S MS ID NO. 78092456 Association: JO		4)	Applicant Address: ZISUKUMELE P SCHOOL PO BOX 594 UMZINTO
5)	Existing Licence ID NO. NOT APF	e Holder: NOT APPLICABLE PLICABLE	6)	4200 Existing Licence Holder Address: NOT APPLICABLE
7)	Type of applicat	ion: NEW OPERATING LICENCE	8)	Operating Licence Number: LGKZN0503000428
9)	Vehicle Type: M	INIBUS	10)	1 X 15 (SEATED) + 0 (STANDING)
11)	Region: HARRY	GWALA		
12.1	22067A21004R10049320 - JOLIVET TO DURBAN FROM APPROVED TAXI RANK IN IMPUNGA INTO AND ALONG R612, DROP ONLY ALONG R612 TO UMZINTO DROP IN UMZINTO, BACK TO R612 AND TURN LEFT TO JOIN N2 FREEWAY AND PROCEED INTO M4 / ALBERT LUTHULI HIGHWAY, LEFT INTO SMITH STREET, RIGHT INTO WARWICK AVENUE TO RANK 292C ON WARWICK AVENUE, DURBAN AND RETURN WITH PASSENGERS FROM RANK 292C, WARWICK AVENUE DURBAN. TURN LEFT TO JOIN WEST STREET AND TURN RIGHT ALONG PARK STREET RIGHT TO JOIN (M4) / ALBERT LUTHULI HIGHWAY INTO N2 FREEWAY, TURN LEFT AND RIGHT AGAIN TO JOIN R612 AND PROCEED TO THE STARTING POINT AT IMPUNGA.			
12.2	2100HE22067A00049321 - IMPUNGA TO HIGHFLATS IMPUNGA TO HIGHFLATS FROM APPROVED TAXI RANK IN IMPUNGA,KENTERTON INTO AND ALONG R612 TO HIGHFLATS TAXI RANK AND RETURN WITH OWN PASSENGERS. (DROP AND PICK UP AT MACKENZIE KNOGHKAR MASHU,STUARTVILLE, HLUTANKUNGU, GOXE NKAWINI, JOLIVET, NJANE R,SJAHILE, KENTERTON, IMPUNGA.			
12.3	22067A22067A00049322 - IMPUNGA TO UMZINTO FROM APPROVED TAXI RANK IN IMPUNGA, KENTERTON INTO AND ALONG R612 (DROP ONLY) STRAIGHT INTO UMZINTO AND RETURN ALONG THE SAME ROUTE WITH PASSENGERS. START DROPPING IN KENTERTON, IMPUNGA SJAHILE, NJANE R, JOLIVET, NKAWINI, GOXE HLUTHANKUNGU, NGU, AND STUARTVILLE.			
12.4	FROM APPROVE MA SHANELA, J/ TURN RIGHT INT M4/ALBERT LUT INTO WEST STR	ABULANE, UMHLOKLANEB, ALONG DIST ROAD D20 TO TUR TO UMZINTO (DROP ONLY) AND BACK INTO R612. TURN LE HULI HIGHWAY, LEFT INTO SMITH STREET, RIGHT INTO W/	RN LEFT II FT AT PA ARWICK /	A, MNGOMENI, ARD STORE, BHEKIZIZWE SGHAKAZILE, OGODWENI, N JOLIVET AND TAKE R612. DROP ONLY AND PROCEED STRAIGHT RK RYNIE INTO N2 FREEWAY, AND PROCEED DIRECT INTO AVENUE TO RANK 292 C ON WARWICK AVENUE AND RETURN. LEFT GHWAY, INTO THE SOUTH COAST FREEWAY (N2) AND PROCEED
12.5	FROM APPROVE ROAD D20, TURI PASSENGERS A	N LEFT IN JOLIVET AND TAKE R612 (DROP ONLY) PROCEE	D STRAIG	A, OGODWENI, MASHANELA, JABULANI, UMHLAHLANE ALONG DIST 3HT, TURN RIGHT INTO UMZINTO AND WAIT FOR OWN AIGHT TO NYAVINI, PASSING THROUGH FLENCHI, HLONGWA,

		transport Department: Transport		GAZETTE LGKZNG38-2022-DEC	
	AND AND AND A	Province of KwaZulu-Natal		REGION: ALL	
1)	Application Nun	nber: APP0147695	2)	Gazette Number: LGKZNG38-2022-DEC	
3)	Applicant: DEVE ID NO. 71090750 Association: UN ASSOCIATION		4)	Applicant Address: PO BOX73 HYPER BY SEA 4053	
5)	Existing Licence ID NO. NOT APP	e Holder: NOT APPLICABLE LICABLE	6)	Existing Licence Holder Address: NOT APPLICABLE	
7)	Type of applicat	ion: NEW OPERATING LICENCE	8)	Operating Licence Number: LGKZN1403000422	
9)	Vehicle Type: M		10)	1 X 9-16 (SEATED) + 0 (STANDING)	
11)	Region: GREAT	ERNORTH			
12.1	12.1 2206U82206LS00054238 - CENTENARY ROAD TO UMHLANGA ROCKS FROM TAXI RANK ON MARKET ROAD, LEFT INTO ALICE STREET, INTO OLD FORT ROAD, LEFT INTO NMR AVENUE, LEFT INTO STANGER STREET INTO M4, INTO NORTHWAY, RIGHT INTO BEACHWAY, LEFT INTO KENSINGTON DRIVE, INTO NEWPORT AVENUE, INTO WILLIAM CAMPBELL DRIVE, LEFT INTO ADDISON DRIVE, AND CONTINUE TO UMHLANGA ROCKS DRIVE. RETURN ALONG ADDISON DRIVE, RIGHT INTO WILLIAM CAMPBELL DRIVE, INTO NEWPORT AVENUE, INTO KENSINGTON DRIVE, RIGHT INTO MARGARET MAYTOM AVENUE AND PROCEED TO UMHLANGA ROCKS DRIVE AND RETURN TO APPROVED RANK.				
12.2	2206LS2206LS00054240 - REDHILL TO LA LUCIA FROM AN APPROVED TAXI RANK ON BLACKBURN ROAD (RED HILL) ALONG BLACKBURN ROAD, INTO NORTHWAY, LEFT INTO BEACHWAY, LEFT INTO KENSINGTON DRIVE, INTO NEWPORT AVENUE, RIGHT INTO AUBREY DRIVE, LEFT INTO DAVID AVENUE, LEFT INTO BREAMER AVENUE, RIGHT INTO ARMSTRONG AVENUE, AND PROCEED TO LA-LUCIA RANK, OPPOSITE LA-LUCIA MALL FROM LA-LUCIA TAXI RANK INTO ARMSTRONG AVENUE RIGHT IN WILLIAM CAMPBELL DRIVE, LEFT INTO ADDISON DRIVE LEFT INTO UNAL RAOKS DRIVE, LEFT INTO NORTHWAY, INTO N.M.R AVENUE INTO WALNUT ROAD, RIGHT INTO MANSFIELD ROAD, RIGHT INTO MARKET ROAD AND PROCEED TO RANK ON MARKET ROAD RETURN ROUTE SAME AS 1.				
12.3	2206LS2206LS00	0054243 - 3. UMHLANGA ROCKS TO DURBAN CBD.			
	INTO TANAGER RIGHT INTO LAGOON DRIVE, RIGHT INTO LIGHTHOUSE ROAD RIGHT INTO UMHLANGA ROCKS DRIVE, LEFT INTO ADDISON DRIVE, PROCEED TO LA-LUCIA TAXI RANK, FROM LA LUCIA TAXI RANK INTO ARMSTRONG AVENUE, LEFT INTO WILLIAM CAMPBELL DRIVE, INTO NEWPORT AVENUE, INTO KENSINGTON DRIVE, RIGHT INTO BEACH WAY, LEFT INTO NORTHWAY, INTO N.M.R AVENUE, INTO WALNUT ROAD, RIGHT INTO ORDINANCE ROAD, NITO LOPOLD STREET, RIGHT INTO WARWICK AVENUE, INTO MARKET ROAD AND PROCEED TO THE RANK ON CENTENARY ROAD AND RETURN ALONG THE SAME ROUTE.			AVENUE , LEFT INTO WILLIAM CAMPBELL DRIVE , INTO NEWPORT VAY , INTO N.M.R AVENUE , INTO WALNUT ROAD , RIGHT INTO	
12.4	2206LS2206LS00	0054244 - 4. UMHLANGA VIA LA LUCIA TO DURBAN CBD.			
	INTO TANAGER WAY, RIGHT INTO LAGOON DRIVE, RIGHT INTO LIGHTHOUSE ROAD, RIGHT INTO UMHLANGA ROCKS DRIVE, LEFT INTO ADDISON DRIVE, LEFT INTO WILLIAM CAMPBELL DRIVE, RIGHT INTO ARMSTRONG AVENUE AND PROCEED TO LA LUCIA TAXI RANK, BACK INTO ARMSTRONG AVENUE AND PROCEED TO LA LUCIA TAXI RANK, BACK INTO ARMSTONG AVENUE, LEFT INTO BREAMAR AVENUE, RIGHT INTO DAVID AVENUE, RIGHT INTO AUBREY DRIVE, LEFT INTO NEWPORT AVENUE, INTO KENSINGTON DRIVE, RIGHT INTO BEACHWAY, RIGHT INTO NORTHWAY, INTO BLACKBURN ROAD, AND LEFT INTO NORTHCOAST ROAD INTO UMGENI ROAD, RIGHT INTO LEOPOLD STREET, RIGHT INTO WARWICK AVENUE AND PROCEED TO THE RANK IN CENTENARY ROAD.				
12.5	2206LS2206LS00	0054245 - 5. UMHLANGA VIA REDHILL TO DURBAN CBD.			
	NEWLANDS DRI DRIVE , INTO UN RIGHT INTO LEC CENTENARY RC	IHLANGA ROCKS DRIVE , RIGHT INTO NORTHWAY , INTO BI POLD STREET , RIGHT INTO WARWICK AVENUE, INTO CEN AD.	E , INÍTO H LACK BU TENARY	IERALD, LEFT INTÓ CAMPBELL DRIVE, RIGHT INTO HERRWOOD RN ROAD, LEFT INTO NORTH COAST ROAD, INTO UMGENI ROAD,	
12.6	2206LS2206LS00	0054247 - 6. UMHLANGA VIA SOLDIERS WAY TO CENTENARY	Y ROAD		
	LEFT INTO THE		ORDAN/	AY, RIGHT INTO LAGOON DRIVE, RIGHT INTO LIGHTHOUSE ROADS, ANCE ROAD , INTO LEOPOLD STEET, RIGHT INTO WARWICK CENTENARY ROAD.	

		transport Department: Transport Province of KwaZulu-Natal		GAZETTE LGKZNG38-2022-DEC REGION: ALL
1)	Application Nun	ber: APP0147714	2)	Gazette Number: LGKZNG38-2022-DEC
3)	Applicant: TS G ID NO. 68061154 Association: INA		4)	Applicant Address: 34 KARANTEEN GARDENS NEWLANDS EAST 4037
5)	Existing Licence ID NO. 48020604	9 Holder: O MTOLO 98081	6)	Existing Licence Holder Address: G 2975 MFUNDISI ROAD NTUZUMA KZN KWA-ZULU NATAL 4359
7)	Type of applicat	ion: NORMAL TRANSFER	8)	Operating Licence Number: LGKZN1403000697
9)	Vehicle Type: M	INIBUS	10)	1 X 13 (SEATED) + 0 (STANDING)
11)	Region: GREAT	ER NORTH		
12.1		0054647 - EMTSHEBHENI TO KWA-MASHU CROSSRO. BENI TAXI, RIGHT ALONG M25, RIGHT MALANDELA RU		CROSSROADS TAXI RANK.
12.2	FROM: EMTSHE	0054662 - EMTSHEBHENI TO KWA-MASHU MENS HOS BENI TAXI RANK TO KWAMASHU MENS HOSTEL RIGH HE END POINT AT THE INTERSECTION OF JABULA RO	IT TO MALANDE	ELA ROAD, LEFT INTO MUSA ROAD, LEFT INTO JABULA ROAD AND DZO ROAD.
12.3				
12.4	FROM EMTSHEE			TO RAILWAY ROAD,LEFT TO RAILWAY ROAD TO BRIDGE CITY ROAD TAKE LEFT TO M25 BACK TO EMTSHEBHENI TAXI RANK.
12.5	FROM EMTSHEE ROUTE. FROM E		DALMEY MAIN F	JSE IOAD UNTIL EMEPHINI DAM AND RETURN BACK ON THE SAME INTERSECTION P138 AND MOLWENI ROAD AT GWALA'S HOUSE

		transport Department: Transport		GAZETTE LGKZNG38-2022-DEC REGION: ALL	
	SALAR SALAR	Province of KwaZulu-Natal			
1) 3)	Applicant: TS G ID NO. 68061154		2) 4)	Gazette Number: LGKZNG38-2022-DEC Applicant Address: 34 KARANTEEN GARDENS NEWLANDS EAST	
5)	Existing Licence ID NO. 48020604	e Holder: O MTOLO 198081	6)	4037 Existing Licence Holder Address: G 2975 MFUNDISI ROAD NTUZUMA KZN KWA-ZULU NATAL 4359	
7)	Type of applicat	ion: NORMAL TRANSFER	8)	Operating Licence Number: LGKZN1403001310	
9)	Vehicle Type: M		10)	1 X 13 (SEATED) + 0 (STANDING)	
11)	Region: GREAT				
12.1	FROM EMTSHEE	0054647 - EMTSHEBHENI TO KWA-MASHU CROSSROADS 3ENI TAXI, RIGHT ALONG M25, RIGHT MALANDELA ROAD	RIGHT TO	CROSSROADS TAXI RANK.	
12.2	FROM: EMTSHE	0054662 - EMTSHEBHENI TO KWA-MASHU MENS HOSTEL BENI TAXI RANK TO KWAMASHU MENS HOSTEL RIGHT TO HE END POINT AT THE INTERSECTION OF JABULA ROAD A		ELA ROAD, LEFT INTO MUSA ROAD, LEFT INTO JABULA ROAD AND OZO ROAD.	
12.3	22060A22060A00054664 - FROM EMTSHEBENI TAXI RANK USING ROUTE TO M25 EMTSHEBHENI TAXI RANK AND TO AREAS DESCRIBED ABOVE TO TONGAAT TAXI RANK PROCEED ALONG NTOKOZO ROAD, RIGHT MUSA ROAD, RIGHT MALANDELA ROAD, INTO HANSLET ROAD, RIGHT ABERDARE DRIVE, RIGHT PHOENIX HIGHWAY, PASS MAHATMA GHANDI MEMORIAL HOSPITAL LEFT R102, TURN RIGHT PHOENIX HIGHWAY, LEFT R102, RIGHT INANDA ROAD, LEFT IRELAND STREET, DROP OFF AT VERULAM TAXI RANK, TURN AROUND AT THE RANK AND PROCEED ON IRELAND STREET, RIGHT INANDA, RIGHT R102, LEFT INTO MARKET LANE AND PROCEED TO TONGAAT TAXI RANK AND RETURN BACK ON THE SAME ROUTE TO VERULAM TAXI RANK PROCEED ALONG NTOKOZO ROAD, RIGHT MUSA ROAD, RIGHT MALANDELA ROAD, RIGHT INTO M25 ALONG M25, LEFT INTO R102, TURN RIGHT PHOENIX HIGHWAY, LEFT INTO B102, RIGHT INANDA ROAD, LEFT TURN IRELAND STREET DROP OFF AT VERULAM TAXI RANK AND RETURN THE SAME ROUTE.				
12.4	22060A2206MY00181490 - INANDA TO BRIDGE CITY FROM EMTSHEBHENI TAXI RANK ALONG M25 TURN RIGHT TO DALMENY ROAD,LEFT TO RAILWAY ROAD,LEFT TO RAILWAY ROAD TO BRIDGE CITY OFF-LOADAND PICK UP PASSENGERS BACK TO RAILWAY ROAD RIGHT TO DLMENY ROAD TAKE LEFT TO M25 BACK TO EMTSHEBHENI TAXI RANK.				
12.5	220BGR220BGR00194094 - EMTSHEBHENI PICK UP POINTS.				
	PICK UP POINT	ONE.			
		3HENI TAXI RANK ON M25 PROCEED TO P138 LEFT TO KIN AD, JOIN P138, TURN RIGHT TO M25 AND BACK EMTSHEB		ZULU ROAD, PROCEED TO NAMIBIA FROM NAMIBIA BACK TO RANK.	
	PICK UP POINT				
		SHENI TAXI RANK ON M25, STRAIGHT TO P138, LEFT TO DA ROAD TURN RIGHT TO P138 JOIN M25 BACK TO EMTSHEE		AIN ROAD UNTIL EMEPHINI DAM, FROM EMEPHINI DAM BACK TO I RANK.	
	PICK UP POINT				
		3HENI TAXI RANK ON M25, STRAIGHT TO P138 TURNING A 25 BACK TO EMTSHEBHENI TAXI RANK.	T THE INTI	ERSECTION P138 AND MOLWENI ROAD AT GWALA'S HOUSE BACK	
12.6	220BGR220BGR00194096 - EMTSHEBHENI TO EMTSHEBHENI				
		3HENI TAXI RANK ON M25, STRAIGHT TO P138, TURN RIGH RIGHT M27, LEFT M25 AND RIGHT INTO EMTSHEBHENI TA		IAMED ROAD, PASS OLD POST OFFICE UNTIL GOGO VUMA STORE,	
	PICK UP POINT	FWO.			
	FROM EMTSHEE M25 BACK TO EI		CONGO A	ND RETURN BACK UNNAMED ROAD TURN RIGHT TO M27 RIGHT TO	
	PICK UP POINT	THREE.			
		BHENI TAXI RANK ON M25, RIGHT TO M27, LEFT ON UNNAI DIN M25 BACK TO EMTSHEBHENI TAXI RANK.	MED ROAD	UNTIL NYONITHWELENYE AND RETURN TO UNNAMED ROAD	
	PICK UP POINT	FOUR.			
				E EXTENSION, PASS MBONAMBI GENERAL DEALER UNTIL SS R, LEFT TO M27 JOIN M25 BACK TO EMTSHEBHENI TAXI RANK.	
	PICK UP POINT	-IVE.			
	FROM EMTSHEE		ETAFULE	NI/ EKUKHANYENI AND RETURN BACK TO M27 JOIN M25 BACK TO	
	PICK UP POINT	SIX.			
10.7	FROM NGOQOK	AZI JOIN UNNAMED ROAD LEFT TO M27 JOIN M25 BACK E	MTSHEBH		
12.7	22060A22060A00054665 - EMTSHEBENI TO MOLWENI VIA EMEPHINI & GWALA 'S HOUSE FROM EMTSHEBHENI TAXI RANK ON M25, STRAIGHT TO P138, LEFT DALMEY MAIN ROAD UNTIL EMEPHINI DAM AND RETURN BACK ON THE SAME ROUTE. FROM EMTSHEBHENI TAXI RANK M25, STRAIGHT TO P138 TURNING AT THE INTERSECTION P138 AND MOLWENI ROAD AT GWALA'S HOUSE AND RETURN BACK ON THE SAME ROUTE.				

		transport		GAZETTE
2		Department: Transport		LGKZNG38-2022-DEC
-	Although Sure	Province of KwaZulu-Natal		REGION: ALL
	Application Nun	nber: APP0147801	2)	Gazette Number: LGKZNG38-2022-DEC
	Applicant: THUT ID NO. 86062759 Association: NC		4)	Applicant Address: 117 EARLSFIELD DRIVE NEWLANDS WEST 4037
	Existing Licence ID NO. 54122552	e Holder: NHLANHLA NGCOBO 254080	6)	Existing Licence Holder Address: 117 EARLSFIELD DRIVE NEWLANDS WEST 4037
	Type of applicat	tion: DECEASED TRANSFER AND NEW OPERATING	8)	Operating Licence Number: 1285538
	Vehicle Type: B		10)	1 X 36+ (SEATED) + 0 (STANDING)
) .1		WENI AND ILEMBE 44 - VARIOUS BUS ROUTES – THANDABANTU STORE TO LO		
	ACCESS ROAD, ACCESS ROAD, CONNAUGHT BF OUTWARD JOUF FROM LORNE S CONNAUGHT BF CASTLE HILL DF THANDABANTU SUBJECT TO TH	SANTU STORE ACCESS ROAD, ALONG NTUZUMA MAIN ROAL OLD ROAD TO DUKUZA STREET AT TRAINING CENTRE ON I TO CASTLEHILL ROAD, HILLDALE ROAD, BRIARDALE ROAD RIDGE, UMGENI ROAD, BEATRICE STREET, CROSS STREET, RNEY: TREET BUS RANK, LORNE STREET, CARLISLE STREET, CEN RIDGE, NORTH COAST ROAD, SEA COW LAKE ROAD, INAND RIVE, ONTO NEWLANDS WEST ACCESS ROAD, KHANGELA S ACCESS ROAD, ALONG NTUZUMA MAIN ROAD IN D SECTIO	DUKUZA , KWA MA , CARLISI ITENARY A ROAD, TREET T N FOR 2.4 IP FROM	CTION FOR 2.4 KILOMETERS AND RETURN TO THANDABANTU STREET, ONTO KHANGELA STREET ONTO NEWLANDS WEST ISHU ROAD, INANDA ROAD, SEA COW LAKE, NORTH COAST ROAD, E STREET, CENTENARY ROAD, LORNE STREET BUS RANK. ROAD, ALICE STREET, ALBERT STREET, UMGENI ROAD, KWA MASHU ACCESS ROAD, BRIARDALE ROAD, HILLDALE ROAD, O TRAINING CENTRE ON DUKUZA STREET TO OLD ROAD INTO 4 KILOMETERS INTO THANDABANTU STORE ACCESS ROAD. ENTERING THE N2 UP TO THE TERMINUS AND ON THE OUTWARD
	FROM THANDAE INWARD JOURN FROM THANDAE ROAD, KWA MAS SMUTS HIGHWA ROAD BARKIER, OUTWARD JOUF MARKET ROAD,	SANTU STORE, NTUZUMA MAIN ROAD FOR A DISTANCE OF SHU, ACCESS ROAD, INANDA ROAD, LINK ROAD, N2 GLIDE (Y, WESTRIDGE OVERPASS, RAMSAY AVENUE, BEREA ROA NEY: LEOPOLD STREET, CANNOGATE ROAD, BEREA ROAD, JAN SHU ACCESS ROAD, BRIADALE ROAD, HILLDALE ROAD, CAS	OFF UMG D NORTH SMUTS H	METERS TO CASTLE HILL ROAD, HILLDALE ROAD, BRIARDALE ENI ROAD, ALPINE ROAD, UMGENI ROAD, BRICKFIELS ROAD, JAN I, OLD DUTCH ROAD, ALICE STREET, MARKET ROAD, MARKET HIGHWAY, BRICKFIELD, ALPINE ROAD, UMGENI ROAD, N2, INANDA ROAD, NTUZUMA MAIN ROAD, DISTANCE OF 5.6 KILOMETERS TO
	INWARD JOURN FROM THANDAE ACCESS ROAD, HILLDALE DRIVE NORTHWAY RIG OUTWARD JOUF UMHLANGA ROO ROAD, ALONG F NEWLANDS WES	3ANTU STORE, ACCESS ROAD ALONG NTUZUMA MAIN ROAL OLD ROAD TO DUKUZA STREET, ONTO KHANGELA STREET E, BRIADALE DRIVE, INANDA ROAD ACROSS INTO RIVERSID HIT INTO UMHLANGA ROCKS DRIVE TO THE BUS TERMINUS RNEY: CKS BUS TERMINUS INTO UMHLANGA ROCKS DRIVE INTO N RIVERSIDE ROAD INTO INANDA ROAD, KWA MASHU, ACCESS	ONTO N E ROAD (3. IORTHW/ S ROAD, RE ONTO	AY DRIVE ALONG NORTHWAY DRIVE RIGHT INTO RIVERSIDE BRIARDALE ROAD, HILLDALE ROAD, CASTLE HILL DRIVE, DUKUZA STREET TO OLD ROAD INTO THANDABANTU ACCESS
	ROUTE 4 FROM THANDAE	BANTU STORE TO PROSPECTON		NADANTO ACCESS NOAD.
	TO DUKUZA STF DRIVE, HILLDAL TERMINUS, MOT OUTWARD JOUF	BANTU STORE, NTUZUMA MAIN ROAD, D SECTION FOR 2.4 K REET TO TRAINING CENTRE ON DUKUZA STREET ONTO KH/ E DRIVE, BRIARDALE DRIVE, INANDA ROAD, N2 SOUTH, PRO TOR ASSEMBLIES. RNEY:	ANGELA S DSPECTO	ERS AND RETURN TO THANDABANTU, ACCESS ROAD, OLD ROAD STREET ONTO NEWLANDS WEST ACCESS ROAD TO CASTLE HILL IN DRIVE JOYNER ROAD, WILLCOX ROAD, PROSPECTON ROAD
	BRIARDALE DRI DUKUZA STREE STORE ACCESS	VE, HILLDALE DRIVE, CASTLE HILL DRIVE, ONTO NEWLAND T TO OLD ROAD INTO THANDABANTU ACCESS ROAD, NTUZ ROAD.	S WEST, UMA MA	YNER ROAD PROSPECTON ROAD, N2 (NORTH), INANDA ROAD, ACCESS ROAD, KHANGELA STREET TO TRAINING CENTRE ON IN ROAD IN D SECTION FOR 2.4 KILOMETERS INTO THANDABANTU
	OUTWARD JOUF ROUTE 5	IE RESTRICTION THAT ON THE INWARD JOURNEY NO PICKI RNEY NO SETTING DOWN FROM THE TERMINUS UNTIL REA BANTU STORE TO JACOBS:		/I ENTERING THE N2 UP TO THE MAIN TERMINUS AND ON THE IANDA ROAD.
	INWARD JOURN FROM THANDAE TO DUKUZA STF HILLD RIVE, HILL LANDSDOWN R OUTWARDS JOU	EY: SANTU STORE, NTUZUMA MAIN ROAD D SECTION FOR 2.4 K REET TO TRAINING CENTRE ON DUKUZA STREET ONTO KH/ LDALE DRIVE, BRIARDALE DRIVE, INANDA ROAD N2 LEFT, E DAD, LERWICK ROAD, JACOBS TERMINUS. JRNEY:	ANGELA S DWIN SV	
	ROAD, BRIARDA STREET TO OLD ROAD.	LE DRIVE, CASTLEHÍLL DRIVE ONTO NEWLANDS WEST, ÁC) ROAD INTO THANDABANTU ACCESS ROAD ALONG NTUZU	CESS RC MA MAIN	DAST ROAD, EDWIN SWALES V. C DRIVE, N2 NORTH, INANDA AD, KHANGELA STREET TO TRAINING CENTRE ON DUKUZA ROAD IN D SECTION FOR 2.4 KILOMETERS INTO THANDABANTU
	OUTWARD JOUF ROUTE 6	IE RESTRICTION THAT ON THE INWARD JOURNEY NO PICKI RNEY NO SETTING DOWN FROM THE TERMINUS UNTIL REA BANTU STORE TO POINT		
	INWARD JOURN FROM THANDAE ACCESS ROAD, ROAD TO CASTL ROAD, ARGYLE OUTWARD JOUF	EY: SANTU STORE ACCESS ROAD, ALONG NTUZUMA MAIN ROAI OLD ROAD DUKUZA STREET AT TRAINING CENTRE ON DUK LEHILL ROAD THEN HILLDALE ROAD, BRIARDALE ROAD, KW ROAD, BRICKHILL ROAD, CROSS WEST STREET, POINT RO, NEY:	(UZA STF /AMASHU AD TO PC	
	FROM POINT RO ROUTE 7	DAD, THANDABANTU STORE, SAME AS PER INWARD JOURN	EY IN RE	VERSE.



transport

Department: Transport Province of KwaZulu-Natal

GAZETTE LGKZNG38-2022-DEC **REGION: ALL**

FROM THANDABANTU VIA GREYVILLE TO WINTERTON WALK

FROM THANDABANTU VIA GREYVILLE TO WINTERTON WALK INWARD JOURNEY: FROM THANDABANTU STORE ACCESS ROAD, ALONG NTUZUMA MAIN ROAD IN D SECTION FOR 2.4 KILOMETERS AND RETURN TO THANDABANTU ACCESS ROAD, OLD ROAD TO DUKUZA STREET AT TRAINING CENTRE ON DUKUZA STREET ONTO KHANGELA STREET ONTO NEWLANDS WEST ACCESS ROAD TO CASTLEHILL ROAD THEN HILLDALE ROAD, BRIARDALE ROAD, KWA MASHU ACCESS ROAD, INANDA ROAD, LINK ROAD, N2 GLIDE OFF TO UMGENI ROAD, ALPINE ROAD, STANLEY COPLEY DRIVE, RANDLES ROAD, SPARKS ROAD, SOUTH ROAD, RIDGE ROAD, SPRINGFIELD ROAD, ANNSFIELD ROAD, NOSEBANK AVENUE, KENT AVENUE, UMGENI ROAD, BEATRICE STREET, CROSS STREET, CARLISLE STREET, CENTENARY ROAD, MANSFIELD ROAD, WAWRICK AVENUE, UTWARD JOURNEY: FROM WARWICK AVENUE, MANSFIELD ROAD, CENTENARY ROAD, ALICE STREET, ALBERT STREET, UMGENI ROAD, KENT ROAD, FIRST AVENUE, SPRINGFIELD ROAD, RIDGE ROAD, SOUTH ROAD, RANDLES ROAD, SOUTH RIDGE ROAD, KENT ROAD, FIRST AVENUE, SPRINGFIELD ROAD, NOSEBANK AVENUE, MANSFIELD ROAD, CENTENARY ROAD, ALICE STREET, ALBERT STREET, UMGENI ROAD, KENT ROAD, FIRST AVENUE, OUTWARD JOURNEY: FROM WARWICK AVENUE, MANSFIELD ROAD, CENTENARY ROAD, ALICE STREET, ALBERT STREET, UMGENI ROAD, KENT ROAD, FIRST AVENUE, SPRINGFIELD ROAD, RIDGE ROAD, SOUTH ROAD, RANDLES ROAD, STANLEY COPLEY DRIVE, ALPINE ROAD, MUGENI ROAD, LINK ROAD, INANADA ROAD, KWA MASHU ACCESS ROAD, BRIARDALE ROAD, RANDLES ROAD, CASTLEHILL ROAD, ONTO NEWLANDS WEST ACCESS ROAD, KHANGELA STREET TO TRAINING CENTRE ON DUKUZA STREET TO OLD ROAD INTO THANDABANTU ACCESS ROAD ALONG NTUZUMA MAIN ROAD IN D SCITION FOR 2.4 KILOMETERS INTO THANDABANTU STORE ACCESS ROAD. SUBJECT TO THE CONDITION THAT ALL APPLICANTS REMAIN MEMBERS OF THE BUS ASSOCIATION AND THAT CONSTITUTION FORMS PART OF THE AUTHORITY.

AUTHORITY

THE AUTHORITY IS REVIEWABLE ANNUALLY.

		transport Department: Transport Province of KwaZulu-Natal		GAZETTE LGKZNG38-2022-DEC REGION: ALL
1)	Application Nun	nber: APP0147808	2)	Gazette Number: LGKZNG38-2022-DEC
3)	Applicant: CS N ID NO. 62050604 Association: NC	81081	4)	Applicant Address: 37 CALDENE DRIVE HYDE PARK LADYSMITH 3370
5)	Existing Licence ID NO. NOT APF	• Holder: NOT APPLICABLE LICABLE	6)	Existing Licence Holder Address: NOT APPLICABLE
7)	Type of applicat	ion: NEW OPERATING LICENCE	8)	Operating Licence Number: NOTAVAILABLE
9)	Vehicle Type: M	IDIBUS	10)	1 X 21 (SEATED) + 0 (STANDING)
11)	Region: UTHUK	ELA		
12.1	HOUSE NO.37 C TRIP STARTS AT HOUSE NO.23 C RIGHT TO KINGF KINGFISHER, OF UP ONE (1) CHIL BUFFEL, FROM JUNCTION TO B LEFT TO LEICES TO T JUNCTON , STOP SIGN OF F RAWLINSON RO	ALDENE DRIVE TURN RIGHT TO DE LA REY AVENUE A FISHER AVENUE PICK UP ONE (1) CHILD AT NO.7, TWO (2) CHILD AT HOUSE NO.39, PICK UP TWO (2) CHILD D AT HOUSE NO.83 BUFFEL, PICK UP ONE (1) CHILD A F JUNCTION TURN RIGHT TO LEOPARD STREET AND LESSBOK LANE PICK UP THREE (3) CHILDREN AT HOU TER HOUSE NO.69 LEICESTER TURN RIGHT TO GELC AND TURN TO DE WET STREET TO MONUMENT PRIMA UBY GAILEY DRIVE AND DE WET STREET AND TURN	AND TURN RIGH D (2) CHILDREN DREN AT HOUSE AT HOUSE NO.8 PICK UP TWO (JSE NO.29 BLES JFTE ROAD GO ARY SCHOOL A LEFT TO RUBY 30P OFF THREE	NE (1) CHILD AT HOUSE NO.29 AND PICK UP ONE (1) CHILD AT HT TO HYDE ROAD TURN LEFT TO MULLER STREET THEN TURN IAT NO.13 KINGFISHER, THEN TWO (2) CHILDREN AT NO.37 E NO.88 A KINGFISHER AVENUE, GO STRAIGHT TO BUFFEL PICK 55 AND ALSO PICK THREE (3) CHILDREN AT HOUSE NO.109 2) CHILD AT HOUSE NO.9 LEOPARD, TURN RIGHT FROM THE T- SSBOK, LOAD IS FULL THEN TURN RIGHT TO BUFFEL LANE, TURN STRAIGHT AND TURN RIGHT TO KAREL LANDMAN GO STRAIGHT ND DROP OFF EIGHTTEEN (18) CHILDREN, GO DOWN TO THE 'GAILEY DRIVE AND GO STRAIGHT AND TURN LEFT TO E (3) CHILDREN ALL THESE DROP OFFS END BEFORE 7:30 IN THE HING ALL DROP OFF'S BEFORE 15:30PM.

		transport Department: Transport Province of KwaZulu-Natal		GAZETTE LGKZNG38-2022-DEC REGION: ALL
1)	Application Nun	nber: APP0147809	2)	Gazette Number: LGKZNG38-2022-DEC
3)	Applicant: BN K ID NO. 63071008 Association: KL		4)	Applicant Address: P.O BOX 2253 LADYSMITH 3370
5)	Existing Licence ID NO. 68103003	e Holder: PN KHUMALO 352081	6)	Existing Licence Holder Address: 14 DRAGON ROAD LADYSMITH 3370
7)	Type of applicat	tion: RENEWAL AND NORMAL TRANSFER	8)	Operating Licence Number: LGKZN0303001180
9)	Vehicle Type: M	INIBUS	10)	1 X 14 (SEATED) + 0 (STANDING)
11)	Region: UTHUK	ELA		
12.1		0051140 - FROM KLIPRIVER TAXI RANK TO POINTS WITHIN T ENGERS EN ROUTE.	THE PRO	DVINCE OF KWAZULU-NATAL ONLY. NO PICKING UP OR SETTING
12.2	 2202DH2202DH0053442 - EZAKHENI TO LADYSMITH/LYELL STREET TAXI RANK ROUTE ONE A INBOUND: FROM EZAKHENI TAXI RANK AT SHAKA STREET, ALONG SHAKA STREET TURN INTO P325 LOAD AND OFFLOAD, ALONG P325 TURN LEFT 2010 HELPMEKAAR ROAD LOAD AND OFFLOAD INTO DANSKRAAL LOAD AND OFFLOAD, ALONG HELPMEKAAR ROAD TURN LEFT INTO THOMPSON ROAD INTO ILLING ROAD LOAD AND OFFLOAD ALONG HELPMEKAAR ROAD TURN LEFT 2011 ROAD, TURN LEFT 2012 NON EZAKHENI TAXI RANK AT SHAKA STREET, ALONG SHAKA STREET 2014 ROAD, TURN LEFT INTO THOMPSON ROAD INTO ILLING ROAD LOAD AND OFFLOAD, ALONG HELPMEKAAR ROAD TURN LEFT 2015 ROAD, TURN LEFT 2016 ROAD AND OFFLOAD ALONG MURCHISON ROAD INTO LYELL STREET 2017 OFFLOAD ALONG MURCHISON TURN LEFT 2017 OFFLOAD ALONG CRAWSHAW ROAD INTO NURCHISON 2017 OFFLOAD ALONG CRAWSHAW ROAD INTO NURN LEFT 2010 NDI: 2017 FOM LYELL STREET 2017 OFFLOAD ALONG CRAWSHAW ROAD INTO NURN LEFT 2017 OFFLOAD ALONG CRAWSHAW ROAD INTO NURN LEFT 2017 OFFLOAD ALONG CRAWSHAW ROAD INTO NURN LEFT 2010 NDI: 2010 FROM LYELL STREET 2010 CRASHSHAW ROAD TURN RIGHT 			
	INDUSTRIAL AR	· · · · ·		
12.3		ISE THE SAME ROUTE AS PER FORWARD ROUTE. 00051141 - CONDITIONS/RESTRICTIONS		
	ON THE INBOUN THE MAGISTERI ON THE RETURI ENTRY OR RANI TO THE BOARD WITHOUT HAVIN	AL OF KLIPRIVER UNTIL REACHING THE DESTINATION RAN N TRIP TO KKLIPRIVER, NO PASSENGERS MAY BE SET DOW KING ON PRIVATE PROPERTY IS NOT PERMITTED WITHOUT BEFORE ISSUE OPERATING LICENCE. IG ENTERED INTO AN AGREEMENT WITH OTHER OPERATO THE PICKING UP OR SETTING DOWN OF PASSENGERS ON	EYTOWN K. 'N UNTIL PERMIS RS ON A	NO PASSENGERS MAY BE PICKED UP ENROUTE FROM LEAVING
	AT RANKS, WHE RANK, EXCESS RANK PERMITS	THER ON -STREET OR OFF-STREET, ONLY THE TAXIS THAT VEHICLES MUST HOLD ELSEWHERE AT DESIGNATED HOLD OR LETTERS OF AUTHORITY MUST BE PRODUCED IN RESP	ING ARE	
	RANK PERMITS OR LETTERS OF AUTHORITY MUST BE PRODUCED IN RESPECT OF ALL RANKS IN MUNICIPAL ARREARS, IN PARTICULAR MAJOR TOWNS AND CITIES. THE ALLOCATION OF ANY ROUTE OR PORTION OF A ROUTE IS SUBJECT TO THE CONDITION THAT IT HAS BEEN APPROVED AND ALLOCATED IN GOOD FAITH AND THAT SUCH ROUTE WILL BE INVALID SHOULD IT TRANSPIRE THAT THE ROUTE OR PORTION THEREOF WILL, OR HAS CAUSED CONFLICT DUE TO IT HAVING BEEN APPROVED BASED ON INCORRECT OR FALSE INFORMATION SUPPLIED TO THE BOARD OR AS A RESULT OF AN ERROR. IN SUCH INSTANCE THE OPERATING LICENCE MUST BE RETURNED TO THE BOARD FOR CORRECTION. THE VEHICLE MUST BE COVERED BY MOTOR VEHICLE INSURANCE AS WELL AS PERSONAL LIABILITY INSURANCE.			

		transport Department: Transport Province of KwaZulu-Natal		GAZETTE LGKZNG38-2022-DEC REGION: ALL
1) 3)	Applicant: ME S ID NO. 40020554		2) 4)	Gazette Number: LGKZNG38-2022-DEC Applicant Address: P O BOX 14855 MADADENI KWA-ZULU NATAL 2951
5)	Existing Licence ID NO. NOT APP	Holder: NOT APPLICABLE	6)	Existing Licence Holder Address: NOT APPLICABLE
7) 9) 11)	Type of applicat Vehicle Type: M Region: AMAJU		8) 10)	Operating Licence Number: LGKZN0103000126 1 X 15 (SEATED) + 0 (STANDING)
12.1	FROM KWABES AND 5), VIA WAL MAGISTRATES (RAILWAY STATI STATION/NEWC STREET ENTER (ISCOR PTY LTE TURN RIGHT AT RIGHT PROCEE TURN RIGHT TO TURN LEFT ENT ENTER NEWCAS	L TÖ WALL SHOP, VIA SUÄGERY, VIA EŻINCWADINI, VIA M DFFICE, VIA POLICE STATION, TURN RIGHT AT INGAGANE DN, VIA KARBOCHEM, TURN LEFT OR ENTER N11 ROAD, 1 ASTLE HIGH SCHOOL, TURN LEFT AT KIRKLAND STREET, APPROVED NEWCASTLE TAXI RANK. RETURN WITH SAMI), TURN OFF. TURN LEFT AT EMATSHENI AMHLOPHE PRO T-JUNCTION, TURN LEFT AT ROBOT BEER WHOLESALE, 1 D ON ROAD, VIA SECTION 5, AMAJUBA COLLEGE, MAGIST INGAGANE INTERSECTION. AT KEWWAY MOTORS (MATL ER ROAD 11 AND TURN RIGHT INTO ALLEN STREET TO NI	IAZIBUYE INTERSEC FURN RIGH TURN RIGE E ROUTE T DOCEED STF ENTER RO RATES OF IKUSA) RO EWCASTLI VOORTRE	HT AT VOORTREKKER STREET PROCEED ACROSS TERMINUS O MADADENI TOWNSHIP OR FROM BESTER STOP T-DISJUNCTION AAIGHT VIA OLD KZT DEPOT, VIA WORLD OF PRAISE CHURCH, AD BETWEEN SECTION 2 EAST AND SECTION 5 WEST, TURN FICE AND POLICE STATION PROCEED TO INGAGANE T-JUNCTION, BOT PROCEED STRAIGHT VIA RAILWAY STATION KARBOCHEM, E. VIA ARBOR PARK TOWN HOUSES, PROCEED ON ALLEN STREET KKER STREET PROCEED ACROSS TERMINUS STREET ENTER
12.2	FROM N SECTIO CLINIC OR RIGH MUZIKAYISE JU BREWERY VIA V CENTRE. AT RO INGAGANE ROB ROAD. VIA LIGH LEFT AT KIRKLA	T. TURN RIGHT ENTER M SECTION. TURN RIGHT AT ROAL NIOR PRIMARY, TURN RIGHT ENTER L SECTION STRAIGH IRGINIA SUPERMARKET, VIA MADADENI LIGHT INDUSTRII BOT TURN RIGHT ENTER MAIN ROAD P483 FROM NEWCA OT CROSS-OVER INGAGANE RIVER TURN LEFT AT KEYW. T AND TEXTILE INDUSTRIES EMABHODINI TO NEWCASTLE	D INTERSE T TURN LE ES, VIA BIN STLE TO C AY MOTOF E VIA PRO	ROAD FROM P1 STOP, VIA POST BOX, TURN LEFT AT STAFFORD CTOIN VIA DEDANGIFUNDE HIGH SCHOOL, TURN LEFT FT ON ROAD BETWEEN SECTION 7 AND SECTION 6 TO MADADENI IDA HARDWARE MOYOMUHLE TAXI RANK AND COMMUNITY SIZWENI, BUFFALO FLATS AND UTRECHT TO NEWCASTLE AT IS ROBOT INTO ASIPHEPHE ROAD ENTER ALBERT WESSELS TECTION SERVICE TURN RIGHT ALLEN STREET PROCEED TURN CROSS TERMINUS STREET, ENTER APPROVED NEWCASTLE TAXI
12.3	FROM R-SECTIC VIA ZENZELE SI AMAJUBA TECH SERVICE, TURN ASIPHEPHE RO, ALTERNATIVE F FROM EGESINI SCHOOL, TURN SUPERMARKET AMAJUBA TECH STRAIGHT, VIA PROTECTION SI	IOPPING COMPLEX, VIA MADADENI HOSPITAL, TURN RIG NOLOGY CENTRE, TURN LEFT ENTER SECTION 2, VIA AM. LEFT AT INGAGANE INTERSECTION ROBOT ROAD 483, VI AD, PROCEED STRAIGHT ENTER ALBERT WESSELS ROAD OUTE SECTION 7 R VIA KHULAKAHLE CRÈCHE, VIA MCEBOWOLI LEFT AT L POST OFFICE BOX, TURN LEFT AT HOUSE L597 VIA MADADENI HOSPITAL, TURN RIGHT AT ROAD INTERS NOLOGY, TURN LEFT, ENTER SECTION 2 ROAD, VIA AMAJ KHWEZI STATION, TURN RIGHT AT ASIPHEPHE ROAD, EN ERVICES, TURN RIGHT, ENTER STREET, PROCEED STREET, PROCEED ACROSS TERMINAL STREET, ENTER	HT AT INTE AJUBA CO A MATUKL), VIA EMAI WAZI PRIM (7, TURN RI SECTION, \ UBA COLL TER ALBE STRAIGH	IARY SCHOOL, TURN RIGHT AT MCEBOWOLWAZI PRIMARY GHT AT MAZULU HIGH SCHOOL, TURN LEFT AT ZENZELE /IA CRIPPLE CENTRE, VIA EDUCATION CIRCUIT OFFICE, VIA .EGE, VIA MAGISTRATES OFFICE AND SAPS STATION, PROCEED RT WESSELS ROAD, VIA AMABHODINI PROCEED STRAIGHT, VIA
12.4	LISTER FARM/S THEKU RIVER/B AT MKHULUKHU TURN LEFT AT I ENTERPRISE, T MATERIAL SUPP NEWCASTLE TO ALBERT WESSE RIGHT INTO ALL	UTHELEZI SHOP 1087, VIA HLONIPHANI REST ON THE RIG LU STORE, TURN RIGHT AT KUSAKUSA/SOMETHING XM S OKOTHWAYO BRICK BLOCKS, TURN RIGHT AT EKHAMDU JRN RIGHT AT MADADENI BREWERY VIA VIRGINIA SUPER 'LY STORE, STRAIGHT MOYOMUHLE TAXI RANK VIA COMI OSIZWENI UTRECHT- STRAIGHT ACROSS INGAGANE RIV LS DRIVE OR STRAIGHT, VIA RAILWAY STATION KARBOCI	HT, ENTEF SECTION, \ ZE LIQUOI MARKET, MUNITY CE /ER ROBO HEM OFF-F	AMILY PACK STORE, TURN RIGHT STRAIGHT, ACROSS THE R 1 SECTION (MTN ARIAL) BUHLEBOMSHADO SHOP, TURN LEFT /IA EYAKHO COMPLEX GO STRAIGHT VIA EKUPHAKAMENI STORE, R STORE L SECTION, VIA MADODA BUTCHERY AND CAFÉ VIA MADADENI LIGHT TEXTILE INDUSTRIES, VIA BINDA BUILDING ENTRE. AT ROBOT TURN RIGHT ENTER MAIN ROAD FROM T TO THE NEXT ROBOT VIA KEYWAY MOTORS, RETURN RIGHT TO RAMP, TURN LEFT ENTER N11 ABOUT 1 KILOMETER DRIVE TURN ET) TURN LEFT AT KIRKLAND STREET, TURN RIGHT AND DRIVE
12.5	FROM NEWCAS ACROSS TERMI PROCEED STRA TURN LEFT AT (NUS STREET, INTO VOORTREKKER STREET, TURN LEFT A IGHT VIA ARBOR PARK SUBURBS, TURN LEFT ENTER N11	AT KIRKLA I ROAD PF THE SAME	M NEWCASTLE TAXI RANK IN NEWCASTLE PROCEED STRAIGHT ND STREET, TURN RIGHT AT ALLAN STREET (MAIN STREET) IOCEED STRAIGHT, TURN RIGHT INTO P483 PROCEED STRAIGHT ROAD TO CAVERN ROBOT, TURN LEFT AT ROBOT, ENTER P483 N ENTER R34 ROAD PROCEED.
12.6	FROM NEWCAS TURN RIGHT TC ALEXANDRA RC	N11, TURN LEFT TO HELPMEKKAR, TURN TO PETERS RC AD, TURN RIGHT TO HARDING STREET ENTER APPROVE	AD, TURN	LEFT TO KIRKLAND STREET, TURN RIGHT ENTER ALLEN STREET, RIGHT TO COLENSE ROAD, TURN LEFT TO R103, ENTER RT TAXI RANK. RETURN WITH THE SAME ROUTE TO NEWCASTLE.
12.7	FROM NEWCAS TURN RIGHT EN WITH THE SAME	TER ALLEN STREET, TURN RIGHT TO N11 JOIN CRAWCHA ROUTE TO NEWCASTLE.		ENTER VOORTREKKER STREET TURN LEFT AT KIRKLAND STREET, T, TURN LEFT ENTER LADYSMITH APPROVED TAXI RANK RETURN
12.8	FROM NEWCAS STREET, TURN INDUSTRIAL, TU		LEFT TO H	

		transport	GAZETTE
- Sh		Department: Transport	LGKZNG38-2022-DEC
\leq	ANNUE ANNUE	Province of KwaZulu-Nata	I REGION: ALL
12.9	FROM NEWCAS KIRKLAND STRE PETERS ROAD,	EET, TURN RIGHT ENTER ALLEN STRE TURN RIGHT TO COLENSO ROAD, TUF GHT TO MNGENI ROAD ENTER APPRO	D ACROSS TERMINUS STREET, TURN RIGHT AT VOORTREKKER STREET, TURN LEFT INTO ET PROCEED STRAIGHT, TURN RIGHT TO N11, TURN LEFT TO HELPMEKKAR, TURN RIGHT TO IN LEFT TO R103, TURN LEFT TO N3, TURN LEFT TO ALICE STREET, TURN LEFT TO ALBERT VED DURBAN TAXI RANK CORNER OF UMNGENI ROAD AND OSBORN ROAD. RETURN WITH THE
12.10	FROM MADADE	0057631 - MADADENI TO ALL SECTION NI SHOPRITE SHOPPING CENTRE TO A PRITE SHOPPING CENTRE.	IS ALL SECTIONS WITHIN MADADENI TOWNSHIP. PICK AND DROP TO AND FROM AND TURN TO
12.11	FROM TAXI RAI STREET, PROCE TURN RIGHT IN STRAIGHT VIA A	EED STRAIGHT TURN RIGHT AT DRAKE TO AMETHYST ROAD PROCEED STRAI	T AT VOORTREKKER STREET TURN LEFT INTO KIRKLAND STREET, TURN LEFT INTO ALLEN INSBURG DRIVE PROCEED STRAIGHT, VIA MONTE VISTA, TURN LEFT INTO AQUAMARINE DRIVE, GHT TURN RIGHT AT DRAKENSBURG DRIVE, TURN LEFT INTO VICTORIA ROAD PROCEED NG CENTRE, TURN RIGHT AT ROBOT INTO ALLEN STREET PICK AND DROP TO AND FROM.
12.12	FROM MADADE VOORTREKKER LEFT INTO N11 INTERSECTION BP GARAGE ON STRAIGHT VIA M	STREET, TURN LEFT AT KIRKLAND ST ROAD PROCEED STRAIGHT TURN RIG ENTER R34 ROAD PROCEED STRAIGH ROAD TO VRYHEID, TURN RIGHT AT (IELMOTH, TURN LEFT AT ENKWALINI I	I. TANK. FROM NEWCASTLE TAXI RANK PROCEED ACROSS TERMINUS STREET INTO REET, TURN RIGHT AT ALLEN STREET PROCEED STRAIGHT VIA ARBOR PARK SUBURB, TURN HT TO P483 ROAD VIA BLAAUBOSCH OSIZWENI TO UTRECHT, TURN RIGHT AT UTRECHT ROAD IT TURN LEFT AT BLOODRIVER ENTER R33 ROAD AND R34 PROCEED STRAIGHT VIA STILWATER CROSS ROADS BEFORE ENTERING VRYHEID PROCEED ON R34 ROAD VIA VRYHEID PROCEED VDUNDULU AREA PROCEED STRAIGHT ON R34 ENTER EMPANGENI MAIN ROAD TURN RIGHT AT IPANGENI, RETURN SAME ROUTE TO MADADENI SECTION 6 NEWCASTLE.
12.13	FROM NEWCAS	TO ROAD R34 TURN RIGHT TO R103	T KER STREET AND TURN LEFT TO 34 KIRKLAND STREET AND TURN LEFT TO 31 ALLEN STREET AND TURN LEFT TO R34 ENTER WITH BACK STREET FRANKFORT WITH RIGHT AND TURN RIGHT VK IN FRANKFORT AND RETURN USING THE SAME ROUTE.
12.14		0057662 - NEWCASTLE TO NORMANDE	
			STREET TURN LEFT WITH SUTHERLAND STREET TURN RIGHT WITH SCOTT STREET TO AND DROP RETURNING USING SAME ROUTE.
12.15	2202BQ2207B50	0057663 - NEWCASTLE TO UTRECHT	
			STREET TURN LEFT TO 34 KIRKLAND STREET AND TURN LEFT TO 31 ALLEN STREET AND TURN OAD AND TURN LEFT TO UTRECHT INTO APPROVED TAXI RANK AND RETURN BACK USING THE
12.16	FROM MADADE COLLEGE, MAG KWASBALI TAVE STRAIGHT TO B INGAGANE ROA (MATUKUSA) RO NEWCASTLE IN	ISTRATE OFFICE. OR FROM MADADEN ERN (BETWEEN 2 AND 3), TURN LEFT M P GARAGE, AMAJUBA DISTRICT MUNI D INTERSECTION. TURN RIGHT AT TH JBOT PROCEED STRAIGHT TO RAILWA TO ARBOR PARK TOWN HOUSES, PRO ER STREET PROCEED ACROSS TERM	WCASTLE JRN LEFT INTO BEER WHOLESALE, TURN RIGHT AT ROBOT, AND PROCEED TO AMAJUBA II LIBRARY, TURN RIGHT TO ROAD INTERSECTION BETWEEN SECTION 2 AND 3, TURN LEFT TO METHODIST CHURCH, PROCEED TO SECTION 1 CLINIC, KHUZANI SHOPPING CENTRE, PROCEED CIPALITY OFFICE, IKHWEZI SECTION/POLICE STATION, TURN RIGHT AT ROBOT, TURN RIGHT TO E ROBOT CROSSING INGAGANE RIVER TO MATUKUSA NEW TOWNSHIP AT KEYWAY MOTORS IV STATION KARBOCHEM. TURN LEFT ENTER ROAD N11 AND RIGHT INTO ALLEN STREET TO ICEED ON ALLEN STREET ENTER NEWCASTLE. TURN LEFT AT KIRKLAND STREET, TURN RIGHT INUS STREET ENTER APPROVED NEWCASTLE TAXI RANK. RETURN WITH THE SAME ROUTE TO
12.17	FROM MADADE BHEKUKUPHIWA TO KWASBALI T MUNICIPALITY (ROBOT, ENTER TURN ENTER RI N11, TURN RIGH VOORTREKKER MADADENI TOW	A RESTAURANT, LEFT AT EHASHINI ST AVERN, TURN LEFT AT METHODIST CI DFFICE, INTO IKHWEZI SECTION, TO M ROAD 0483 FROM UTRECHT, OSIZWEI GHT ALLEN STREET AT KEYWAY MOT IT AT ALLEN STREET TO NEWCASTLE, STREET, PROCEED ACROSS TERMIN /NSHIP	TO NEWCASTLE ATSHENI AMHLOPHE TO ENYOKENI SECTION 3, TURN LEFT VODACOM CONTAINERS TO OP TO ST JOHN CHURCH, TURN RIGHT TOWARDS SHOPRITE CENTRE, RIGHT AT CLINIC NO.7, HURCH, TO CLINIC NO.1 AT SECTION 1 TO SECTION1, TURN LEFT AT BP GARAGE, TO AMAJUBA ADADENI POLICE STATION, TURN RIGHT AT ROBOT, RIGHT AT INGAGANE INTERSECTION NI TO NEWCASTLE, TURN RIGHT AT KEYWAY MOTORS TO EMABHODI, PROTECTION SERVICE ORS PROCEED STRAIGHT, INTO RAILWAY STATION, KARBOCHEM OFF-RAMP TURN LEFT ENTER PROCEED ON ALLEN STREET, TURN LEFT AT KIRKLAND STREET, TURN RIGHT AT US STREET ENTER APPROVED NEWCASTLE TAXI RANK. RETURN WITH SAME ROUTE TO
	ENTER N11, TUP	IT SAME AS ABOVE BUT AT KEYWAY N RN RIGHT AT ALLEN STREET TO NEWO	IOTORS PROCEED STRAIGHT, TO RAILWAY STATION, TO KARBOCHEM OFF-RAMP, TURN LEFT CASTLE, PROCEED STRAIGHT INTO ARBOR PARK SUBURBS PROCEED ALONG TERMINUS RETURN SAME ROUTE TO MADADENI TOWNSHIP.
12.18	FROM ZENZELE FOR DEAF, TUR POLICE STATIO TOWNSHIP. AT AT ROBOT, PRO OFFICE, VIA KHI MADADENI POL PROCEED STRA TEXTILE INDUS PROCEED TURM KHUZANI SHOPI POLICE STATIO	N LEFT CLINIC NO.5, SECTION5, VIA N N, TURN RIGHT TO INGAGANE INTERS KEWAY MOTORS (MATUKUSA) ROBOT DCEED. TURN LEFT AT CLINIC 3 SECTIO UCENTION ROBOT, PROCEED STRA NIGHT, TURN AT KEWAY MOTORS INTO TRIES OFFLOAD AND LOAD ALL AROU V LEFT AT CLINIC 3 SECTION 3 VIA KW. PING CENTER, LEFT AT BP GARAGE V N ROBOT, PROCEED TO NEWCASTLE	MADADENI HOSPITÁL, TURN LEFT AT THOKOZA SHOPPING CENTRE, TURN RIGHT AT SCHOOL TOBEKO L. P. SCHOOL, TURN LEFT OR RIGHT AMAJUBA COLLEGE, VIA MAGISTRATE OFFICE, VIA ECTION, TURN RIGHT AT THE ROBOT CROSSING INGAGANE RIVER, VIA MADIKUSA NEW TURN RIGHT AT INTERSECTION BETWEEN 5 AND 2 TOWARDS BEER WHOLESALE, TURN LEFT DN 3 VIA KWASIBALI TAVERN, TURN LEFT AT METHODIST, VIA SECTION I, VIA AMAJUBA DISTRICT P GARAGE, VIA MAGISTRATE VIA AMAJUBA DISTRICT, VIA IKHWEZI SECTION, TURN RIGHT AT IGHT TURN RIGHT INTO P483 ROAD TO MATUKUSA NEW SETTLEMENT (PICK AND DROP)) ASIPHEPHE ROAD PROCEED STRAIGHT ENTER ALBERT WESSELS DRIVE TO NEWCASTLE ND TEXTILE INDUSTRIES OR RETURN WITH SAME ROUTE TO MADADENI APPROVED TAXI RANK. ASBALI TAVERN, LEFT AT METHODIST, VIA SECTION 1, VIA AMAJUBA DISTRICT VIA IMAGISTRATES OFFICE VIA AMAJUBA DISTRICT VIA IKHWEZI SECTION, RIGHT AT MADADENI AMETHODIST, VIA SECTION 1, VIA AMAJUBA DISTRICT ON DEWCASTLE ND TEXTILE INDUSTRIES OR RETURN WITH SAME ROUTE TO MADADENI APPROVED TAXI RANK.
12.19	FROM BREWER TURN RIGHT AC STRAIGHT, TUR ROAD INTERSEI VIA AMAJUBA TI OFFICE PROCEI VIA RAILWAY ST TOWN HOUSES	RÒSS ROAD MOYOMUHLE TAXI RANK N LEFT ZENZELE SHOPPING CENTER CTION SHORT HOMES. VIA CRIPPLE C ECHNOLOGY CENTRE, LEFT ENTER R ED STRAIGHT TO INGAGANE RIVER, V (ATION, KARBOCHEM, TURN LEFT ENT PROCEED ON ALLEN STREET ENTER) TO NEWCASTLE (FRN (KWAMSIMANGO), TURN LEFT AT BREWERY, VIA ITHALA INDUSTRIAL SITE AT SECTION 6, (TURN RIGHT AT KWADLAMINI CORNER HOUSE BETWEEN HOSPITAL AND SECTION 6, PROCEED AT SECTION 5, PROCEED BETWEEN SECTIONS AND MADADENI HOSPITAL TURN RIGHT AT ENTRE VIA EDUCATION (OFFICE CIRCUIT OFFICE) ROAD BETWEEN SECTION 5 OPENING VELD, DAD FROM OLD KZT DEPOT, BEER WHOLESALER, VIA AMAJUBA COLLEGE, VIA MAGISTRATE IA MATUKUSA NEW TOWNSHIP. AT KEWAY MOTORS (MATUKUSA) ROBOT PROCEED STRAIGHT TER ROAD N11 AND RETURN RIGHT INTO ALLEN STREET TO NEWCASTLE, VIA ARBOR PARK NEWCASTLE, TURN LEFT AT KIRKLAND STREET, TURN RIGHT AT VOORTREKKER STREET, WCASTLE TAXI RANK. RETURN WITH SAME ROUTE TO MADADENI TOWNSHIP.

		tuananaut		0 4 7 F T F
		transport		GAZETTE
1		Department: Transport		LGKZNG38-2022-DEC
	And a state	Province of KwaZulu-Natal		REGION: ALL
12.20	2202BR2202BR0	0057620 - MADADENI (JOBSTOWN / EM/	ASONDEZA) TO MADADENI	
	PRIMARY SCHO VIA ISCOR HOS PROCEED STRA MASONDEZA. AI CLINIC, TURN R SECTION 1 TAXI	OL, PROCEED ACROSS THEKU RIVIA M/ IFEL (INGQAYI HOSTEL) PROCEED STRA JIGHT TURN LEFT SHOPRITE CHECKERS LTERNAIVE ROUTE FROM KWAMDLALO: GHT AT ROAD INTERSECTION PROCEE RANK VIA EKHUZANI, VIA EMBONGOLW CCEED STRAIGHT ENTER MAGISTRATE J	ASKRAAL PROCEED STRAIGHT, ENTER SECTIO	URN RIGHT AT CORNER HOUSE KWAMDLALOSE F-LOAD AND RETURN WITH SAME ROUTE TO HECKERS SHOPPING CENTER, VIA SECTION 3 THODIST CHURCH PROCEED STRAIGHT VIA IA MADADENI POLICE STATION AT THE ROBOT
12.21	2202BR2202BR0	0057621 - MADADENI TO MADADENI (SIE	BHASHA KILBARCHAN)	
		TLE TAXI RANK, TURN LEFT INTO TERM IT AT ALLEN STREET.	INUS STREET, TURN RIGHT AT VOORTREKKER	STREET, TURN LEFT AT KIRKLAND STREET,
	ALTERNATIVE.			
	HOSPITAL NEW VILLAGE RETUP INGAGANE ROA PROCEED STRA	CASTLE PRISON TURN RIGHT INTO ALLE IN SAME ROUTE ACROSS N11, LEFT INT D, TURN LEFT TO KILBARCHEN GOLF C	EN STREET, PROCEED TURN RIGHT INTON11 LA	VENUE RETURN SAME ROUTE TURN LEFT INTO THELEZI STREET VIA OLD POWERSTATION.
	ALTERNATIVE.			
	STREET, PROCE HOSPITAL STRE ROAD TO MADA PROCEED STRA	ED STRAIGHT TURN LEFT AT SUTHERL ET PROCEED STRAIGHT TURN RIGHT A DENI, OSIZWENI AND UTRECHT, TURN F IGHT ENTER VEZIBUHLE SETTLEMENT	DSS TERMINUS STREET, TURN LEFT AT VOORT AND STREET VIA PICK N PAY SHOPPING CENTI LLEN STREET VIA ARBOR PARK SUBURB, TURN SIGHT KARBOCHEM VIA KARBOCHEM PROCEEL (KNOWN AS EMPONGPONGWENI) RETURN WIT IN RIGHT TO BALLANGEIGCH AND RETURN AND	ER VIA TECHNIKON SA. TURN LEFT AT N LEFT ENTER N11 TURN RIGHT INTO P483 D STRAIGHT VIA ROY POINT CEMETERY, H THE SAME ROUTE TO NEWCASTLE
12.22	FROM MADADEL MUNICIPALITY C METHODIST CH AT KWAMABOY/ CLINIC, AND PH ZENZELE SHOP LEFT AT AMAZU ENTERPRISE, TI UTRECHT VIA N STRAIGHT VIA C RESTAURANT VIA POST OFFICE (C VIA LONG HOME DEPOT. ON THE VILAKAZI CORN	DFFICES. TURN RIGHT AT BP GARAGE P URCH. SECTIONS 1 PROCEED STRAIGH A. VIA EHASHINI STOP. VIA ST HOHN CH DCEED VIA MADADENI LIBRARY, VIA BE PING CENTER, TURN RIGHT AND TURN LU HIGH SCHOOL, TURN RIGHT AT ROA JRN RIGHT AT MADADENI BREWERY VI. INE MILE STOP, VIA BLAAUBOSCH ARE. DHUBIMFUNDO S. P. SCHOOL AND VIA X ND HLANGANANI SHOPPING CENTER, F SIZWENI) AND S.A.P.S. STATION, TURN IS HOUSING, TURN RIGHT AT MATSHEK THIRD ROAD FROM KHUZANI SHOPPIN ER HOUSE, VIA 5 STAR CENTRE AND FI	STRATE OFFICE, MADADENI TOWNSHIP, TURN ROCEED STRAIGHT VIA IMBONGOLWENI CHUR TAT FOUR WAY STOP ON ROAD BETWEEN RIV URCH, TURN RIGHT AT CHECKERS SHOPPING (ER WHOLESALE DEPORT, VIA MAZIBUYE TESTI LEFT VIA MADADENI HOSPITAL ROAD BETWEEN D INTERSECTION (ROAD BETWEEN SECTION 6 A MOYOMUHLE TAXI RANK, TURN LEFT AT THE V, TURN RIGHT AT EMPANGENI, TURN LEFT AT OLANI HIGH SCHOOL. TURN RIGHT AT KWAMAS ROCEED STRAIGHT, TURN RIGHT AT KWAMAS ROCEED STRAIGHT, TURN RIGHT AT KWAMAS ROCEED STRAIGHT, TURN RIGHT AT ROAD INT LEFT PROCEED STRAIGHT TO TOP TANK, TUR ETSHENI SECTION, VIA KWA BOB SHOPPING CI G CENTRE, TURN RIGHT VIA KWAMAKHANYA SI RE STATION OSIZWENI, AND TURN RIGHT AT T. SH STORE. EMPOMPINI RETURN SAME ROUTE	CH, VIA KHUZANI SHOPPING CENTRE VIA ERSIDE HOUSES AND SECTION 3 TURN RIGHT CENTER VIA CLINIC SECTION 3, TURN LEFT AT NG STATION. PROCEED STRAIGHT, AT N SECTION 6 AND MADADENI HOSPITAL, TURN AND SECTION7), VIA MADODA SHOPPING ROBOT ENTER ROAD TO OSIZWENI AND ER OSIZWENI TOWNSHIP (SOUTH), PROCEED SHU STOP. TURN LEFT AT MPHAZIMA ERSECTION VIA OSIZWENI BUSINESS ARE, VIA N LEFT KWAMBHOKO (SAND SUPPLY DEPORT) ENTRE, AND MASKOPHASINI, TURN LEFT AT HOPPING CENTER, TURN RIGHT AT KWA V. LIQUOR STORE. PROCEED STRAIGHT VIA
12.23	2100F52202BQ0	0057623 - NEWCASTLE TO NEWCASTLE	(IMPONDO/BAHLOKAZI)	
	STREET, VIA PIC PROCEED VIA C CHEMSFORD R CHEMPSFORD F SAME ROAD R6	CK N PAY SHOPPING CENTRE, PROCEED ALTEX GARAGE (PETROL), VIA RICHVIE DAD, VIA FARMERS ASSOCIATION AUCT GOAD, PROCEED STRAIGHT. AT CHEMP 21 FROM HAIGH SCHOOL VIA CHEMSFO	IT AT TERMINUS STREET, TURN LEFT AT GURTI) STRAIGHT VIA CAPRICORNA HOTEL, ENTER B W CIVIC HALL, VIA BABS SCRAP YARD, VIA NCA ION SALE, TURN RIGHT TO ROAD D502 TO EKU: SFORD DAM, TURN RIGHT INTO ROAD R621 TO RD WATER WORKS. RETURN WITH THE SAME F E ROUTE TO NEWCASTLE APPROVED TAXI RAN	SOUNDARY STREET AT LENOXTON TOWNSHIP, INDU COMBINED SCHOOL, TURN LEFT AT SENI YOUTH DEVELOPMENT CENTRE, ENTER BAHLOKAZI HIGH SCHOOL. RETURN WITH THE ROUTE FROM GIJIMA SCHOOL R621, TURN
12.24	FROM APPROVE KIRKLAND STRE INTO P483 ROAI BLOOD RIVER P STRAIGHT ON T	ET, TURN RIGHT AT ALLEN STREET PR D VIA OSIZWENI TO UTRECHT, TURN RIC ROCEED STRAIGHT ACROSS R33 ROAE HAT ROAD ENTER MONDLO. TURN LEFT	D STRAIGHT ACROSS TERMINUS STREET INTO ' OCEED STRAIGHT, VIA ARBOR PARK SUBURB. T SHT AT UTRECHT ROAD INTERSECTION ENTER ENTER P54 ROAD TO NQUTHU, TURN LEFT AT ' TO MONDLO TAXI RANK. RETURN SAME ROUT	TURN LEFT ENTER N11 ROAD, TURN RIGHT ROAD R34 ROAD. PROCEED STRAIGHT AT KWAGRACE SHOPPING CENTRE PROCEED
12.25	FROM APPROVE KIRKLAND STRE RIGHT INTO P48	ET, TURN RIGHT AT ALLEN STREET PR 3 ROAD VIA OSIZWENI ROAD TO UTREC R CROSSROAD PROCEED ACROSS R33) STRAIGHT ACROSS TERMINUS STREET INTO) OCEED STRAIGHT, VIA ARBOR PARK SUBURB, T HT, TURN RIGHT AT UTRECHT ROAD INTERSEC ROAD ENTER P54 ROAD TO NQUTHU APPROVE	TURN LEFT ENTER N11 ROAD THEN TURN CTION ENTER R34 ROAD. PROCEED STRAIGHT
12.26	FROM NEWCAS KIRKLAND STRE STRAIGHT, TUR STRAIGHT, TUR PROCEED STRA	ET, TURN RIGHT AT ALLEN STREET PR N RIGHT INTO P483 VIA OSIZWENI TO U N LEFT AT BLOOD RIVER ENTER R33 R0		RSECTION ENTER R34 ROAD PROCEED D, TURN LEFT AT STILWATER BP GARAGE
12.27	STRAIGHT, TUR N11 ROAD PROC ROAD PROCEEL BP GARAGE PRO	N LEFT AT KIRKLAND STREET, TURN RI(CEED STRAIGHT, TURN RIGHT INTO P48) STRAIGHT, TURN LEFT AT BLOOD RIVI	K, PROCEED STRAIGHT ACROSS TERMINUS STF 3HT AT ALLEN STREET PROCEED STRAIGHT VI. 3 VIA OSIZWENI TO UTRECHT, TURN RIGHT AT 2F ENTER R33 ROAD AND R34 PROCEED STRAI PAULPIETERSBURG TURN RIGHT AT KRUGER TO NEWCASTLE.	A ARBOR PARK SUBURB, TURN LEFT ENTER UTRECHT ROAD INTERSECTION ENTER R34 IGHT TO VRYHEID, TURN LEFT AT STILWATER



		transport Department: Transport Province of KwaZulu-Natal		GAZETTE LGKZNG38-2022-DEC REGION: ALL
1)	Application Num	1ber: APP0147830	2)	Gazette Number: LGKZNG38-2022-DEC
3)	Applicant: MS B ID NO. 69102855 Association: MC		4)	Applicant Address: P O BOX 634 EMONDLO KWA-ZULU NATAL 3105
5)	Existing Licence ID NO. NOT APP	• Holder: NOT APPLICABLE 'LICABLE	6)	Existing Licence Holder Address: NOT APPLICABLE
7)	Type of applicat	ion: NEW OPERATING LICENCE	8)	Operating Licence Number: LGKZN0803000788
9)	Vehicle Type: M	INIBUS	10)	1 X 15 (SEATED) + 0 (STANDING)
11)	Region: ZULULA	ND		
12.1	FROM MONDLO TAXI RANK, LEFT TO 3RD AVENUE TO GOBINSIMBI, PICKING UP PASSENGERS, JOINING P411 ROAD, PASS POLICE STATION TO GRACE, RIGHT TURN TO P54 TO BLOOD RIVER, TURN LEFT TO R33 TO KINGSLEY, TAYSIDE, PROCEED WITH R33 / R68 TO DUNDEE TAXI RANK AND BACK THE SAME ROUTE WITH PASSENGERS.			
	STARTING POINT: MONDLO TAXI RANK, TURN RIGHT TO 3RD AVENUE, PROCEED TO P463, PICK UP PASSENGERS ON ALL WARDS, TURN LEFT TO R34, TURN RIGHT TO CRESCENT STREET, PASS MPOFINI SECONDARY SCHOOL, PASS VRYHEID STATION, PROCEED TO CHURCH STREET, DELIVERING PASSENGERS TO MASONS STREET, EAST STREET, HIGH STREET, PRESIDENT STREET, LANDROS STREET, DEPUTASIE STREET, WEST STREET, EMNET STREET, FARK STREET, EAWARD STREET, BACK TO CHURCH STREET AND CROSS UTRECHT STREET, TURN RIGHT TO SHOPRITE TAXI RANK, SECOND ROUTE ENTERING VRYHEID, FROM R34, PASS LAKE SIDE, PROCEEDED TO EAST CROSS SOUTH STREET, UITLANDER, HEREN, AFRIKANER, BOREN, MARKET STREET, LUTRECHT TO VRYHEID HOSPITAL AND PRISON, BACK TO EAST STREET, TURN RIGHT TO HLOBANE STREET, STREET, LANDROS STREET, LEFT TO UTRECHT STREET, RIGHT SHOPRITE TAXI RANK, BACK TO MODIO ALONG THE SAME ROUTE.			
12.3	2207/02202BQ10052180 - MONDLO TO NEWCASTLE MONDLO TAXI RANK, LEFT TO 3RD AVENUE, RIGHT TO GOBINSIMBI STREET, PASS POLICE STATION, PROCEED TO P411, RIGHT TO P54, PASS BLOOD RIVER STORE, CROSS R33 TO R34, TURN LEFT TO R37, PASS NINE MILE, LEFT TO N11, TURN TO ALLEN STREET AT THE LAST ROBOT, TURN LEFT AND RIGHT TO NEWCASTLE TAXI RANK AND RETURN WITH PASSENGERS THE SAME ROUTE.			
12.4	2207102207J5000	52183 - MVUZINI TO VRYHEID		
	AVENUE TO P46	3, PICKING UP PASSENGERS ON ALL MONDLO WARDS, LEF VRYHEID STATION, PROCEED TO CHURCH STREET, RIGHT	T TO R3	NI, PASS KWA MCHINSWAQNE CEMETRY, PROCEED TO 3RD 4, RIGHT TO CRESCENT STREET, PASS MPOFINI SECONDARY DROS STREET, RIGHT TO SHOPRITE TAXI RANK, BACK TO MVUZINI
12.5	STARTING POIN	052181 - MONDLO TO NQUTU T: MONDLO TAXI RANK, LEFT TO 3RD AVENUE TO GOBINSII FURN LEFT TO P54, PROCEED TO NQUTU, TURN LEFT TO TA		CEED TO P258, PASS KWAMANYATHI BOTTLE STORE, PASS K, RETURN BACK WITH PASSENGERS THE SAME ROUTE.

2		transport Department: Transport Province of KwaZulu-Natal		GAZETTE LGKZNG38-2022-DEC REGION: ALL	
)	Application Num	ber: APP0147847	2)	Gazette Number: LGKZNG38-2022-DEC	
; ;)	Applicant: N KH. ID NO. 79110152 Association: NO		4)	Applicant Address: 3 KADIRVEL ROAD NORTHDALE 3201	
5)	Existing Licence ID NO. 57032751	e Holder: A KHAN 19083	6)	Existing Licence Holder Address: 95 VEERAPPA ROAD NORTHDALE PIETERMARITZBURG 3201	
')	Type of applicat	ion: DECEASED TRANSFER	8)	Operating Licence Number: LGKZN0403001758	
)	Vehicle Type: M	NIBUS	10)	1 X 12 (SEATED) + 0 (STANDING)	
1)	Region: UMGUN	GUNDLOVU			
2.1	22068T22068T00	053106 - NORTHDALE N0.4 – OLYMPIA WAY TO FREE	DOM SQUARE	TERMINAL	
	INBOUND FROM	REGINA/RESERVOIR- NORTHDALE PRIMARY SCHOOL	OL (KPR0017) 1	TO FREEDOM SQUARE TERMINAL NO2-OFF CHURCH (KPC0001)	
	FROM REGINA.	DLYMPIA, DECCAN, BALHAMBRA, NAIDOO, CHOTA M	OTALA (OLD G	REYTOWN), BHAMBATHA (GREYTOWN), CHURCH,	
		OUTBOUND FROM: FREEDOM SQUARE TERMINAL NO2 - OFF CHURCH (KPC0001) TO REGINA/RESERVOIR - NORTHDALE PRIMARY SCHOOL			
	FROM OLD MARKET, LANGALIBALELE (LONGMARKET), MURPHY, CHURCH, BHAMBATHA (GREYTOWN), CHOTA MOTALA (OLD GREYTOWN), NAIDOO, BALHAMBRA, DECCAN, OLYMPIA, REGINA, RESERVOIR, RETURN REGINA.				
	ALTERNATIVE R	OUTING			
	OUTBOUND A CHURCH, NEW	GREYTOWN, OLD GREYTOWN.			
	OHRTMAN ROAE PERMITTED. SECONDARY RC ALLANDALE : KH BAIJOO : ALLANI BOSHOP: CHURG CORA : DECCAN DAPHINE DECCAN : JUDIT DRESDA : MARIC EAST : CHURCH. EAST : CONGMAI FAILSWORTH JUDITH KHAN : LONGMA ANNING: EAST LONGMARKET : I LORMELIA MANINING: EAST LONGMARKET : I LORMELIA MANINING: EAST MARTHA : MINEF MINERVA MARTHA : MINEF MINERVA MYSORE : OLD C NAIDOO : KHAN- NERINA OLD GREYTOWN	D FROM MANNING AVENUE TO ECHO ROAD. ALONG " UTES: AN – OLD GREYTOWN DALE – NAIDOO CH LOOP _ LORNELIA H – OLYMPIA NO OLYMPIA LOOP RKET _ CHURCH I: MANCHESTER – NEW GREYTOWN - ORTHMANN WURPHY – EAST DRTHMANN RVA – MINERVA GREYTOWN TULSHI - OLD GREYTOWN I : KHAN – BALHAMBRA I: MANCHESTER – NEW GREYTOWN		M MANCHESTER ROAD TO OLD GREYTOWN ROAD, AND IN OF THE ROUTE, THE LOADING OF PASSENGERS IS NOT	

		transport Department: Transport Province of KwaZulu-Natal		GAZETTE LGKZNG38-2022-DEC REGION: ALL
1)	Application Nur	nber: APP0147848	2)	Gazette Number: LGKZNG38-2022-DEC
3)	Applicant: JS N ID NO. 61060156 Association: IM		4)	Applicant Address: P O BOX 23 IMPENDLE
5)	Existing Licence ID NO. NOT APP	e Holder: NOT APPLICABLE PLICABLE	6)	3227 Existing Licence Holder Address: NOT APPLICABLE
7)	Type of applicat	tion: NEW OPERATING LICENCE	8)	Operating Licence Number: LGKZN0403001646
9)	Vehicle Type: M	IINIBUS TAXI	10)	1 X 9-16 (SEATED) + 0 (STANDING)
11)	Region: UMGUN	IGUNDLOVU	-	
12.1	22068T22068T00051028 - IMPENDLE TO BULWER (VIA NEW FOUR CENT).			
	FROM IMPENDLE TAXI RANK, TURN RIGHT INTO MAFAHLENI STREET, TURN RIGHT INTO (P130), THEN OPERATE AS PER ROUTE (1), TURN RIGHT INTO (R617) BULWER ROAD AT NEW FOUR CENT, PASS NCWADI TURN OFF, KWA-MBOKODO, KWA-HLANGANANI, TURN LEFT INTO UNNAMED ROAD, LEADING TO KWA-HLANGANANI CLINIC, DROP OFF ONLY PASSENGERS, RETURN ALONG THE SAME ROUTE, TURN LEFT TO REJOIN (R617) BULWER ROAD, THEN PROCEED TURN LEFT INTO BULWER TAXI RANK.			
	RETURN.			
	FROM BULWER AND IMPENDLE		HEN OP	ERATE AS PER FORWARD ROUTE, BACK TO IMPENDLE DISTRICTS
	RETURN ROUTE		O IMPEN	OFF AND BULWER TAXI RANK, ON FORWARD ROUTE, BUT ON THE IDLE TAXI RANK AND IMPENDLE DISTRICTS. BUT PASSENGERS TO THE MUNICIPALITY.
12.2	22068T22068T00	0051027 - IMPENDLE AND DISTRICT TO BULWER (VIA SOLOK	OHLO)	
	AS PER ROUTE BRIDGE, TURN I ROAD TILL TURI UMKHOMAZANE TURN LEFT INTO	(29), CROSS INZINGA BRIDGE, TURN LEFT AND PROCEED A LEFT INTO (P128), LEADING TO INGWE MUNICIPALITY (BULW N LEFT INTO (P127), PROCEED TO PICK UP AT HALFDEAL, U RIVER, PASS D1356, THEN TURN RIGHT TO REJOIN (P128), D (R617) BULWER ROAD AND PROCEED, TURN RIGHT INTO I	long (f /er), pic Pper - Proce Unname	ED TO PICK UP AT SOLOKOHLO LOCATION, ALONG THE ROUTE,
				PER FORWARD BACK TO IMPENDLE DISTRICT AND IMPENDLE TAXI D).
12.3	22068T22068T00	0051038 - STOFFELTON TO IMPENDLE.		
	TURN LEFT INTO STRAIGHT TO H TURN LEFT INTO BRIDGE THEN C STREET, TURN	D 9D3630, LEÀDING TO MHOTLOUNG, PICK UP ÀND DROP OI IALFDEAL, D (P127), PROCEED TILL COSS UMKHOMAZI BRIDGE, PASS U	FF PASS JMKHON ROUTE	OLLOWING LOCATIONS: CLARENCE, SIMINZA TRIBAL COURT THEN ENGERS, RETURN ALONG THE SAME ROUTE AND PROCEED IAZI LOCATION, NTHEBANE, TURN RIGHT AND CROSS INZINGA FROM IMPENDLE TAXI RANK, TURN RIGHT INTO MAFAHLENI R FORWARD ROUTE BACK TO STOFFELTON

		transport Department: Transport Province of KwaZulu-Natal		GAZETTE LGKZNG38-2022-DEC REGION: ALL
12.4	22068T2100H300	0051024 - 1. INGUGA TO PIETERMARITZBU	RG	
	FORWARD ROU	TE.		
	PRIMARY SCHO PASS EQUTSHII EQUTSHINI BRII	IOL, OKHALWENI THEN PROCEED TO EBH NI LOCATION CROSS KWA-NGIVI RIVER AN DGE THEN PROCEED INTO INTERSECTION	ID THEN PASS KWA-K.ZULU THEN TURN LEF	O (A1881) CROSS EQUTSHINI RIVER AND THEN T INTO (D1226) THEN PROCEED TILL CROSS ID THEN PROCEED PASS KWAMHLAKUVANA
	RETURN.			
	LEADING TO SH PROCEED UNTI LOCATIONS: EP BRIDGE, ENTOK	IALLFISH TO PICK UP AND SETTING DOWN L TURN LEFT INTO (P127) AT THE INTERSI AYIPINI AND (D1234),EMBALIYEZWE STOF	I AND THEN RETURN ALONG THE SAME ROA ECTION OF (D1226) AND (P127)THEN PROCEI E, KWA-BHENCE,KWAQWEBEDE, BRINGTON	N (D1226) AND THEN PROCEED INTO (A1880) AD TILL TURN LEFT TO REJOIN (D1226) THEN ED TILL PASS THE FOLLOWING DISTRICTS OR I, STHUNJWANA, MQABULAGUDU, KWA-KHETHA INI STREET AND THEN LEFT INTO IMPENDLE TAXI
	ALTERNATIVE.			
	AND (P127), THE ROAD, TURN LE GEBHASI STORI FOLLOWING LO EDENDALE ROA HAVELOCK TAX TAXI RANK TO L DROP OFF PASS	EN PROCEED STRAIGHT INTO (P127), PAS: FFT INTO (R617) BULWER ROAD, THEN PR(E, BOSTON FARMERS EXCHANGE AND BC CATIONS: KWASANTI CLINIC, ELANDSKOF ND, DAMBUZA, EDENDALE HOSPITAL, PLES I RANK TO DROP OFF AND THEN PROCEE PROP OFF AND THEN TURN RIGHT INTO H SENGERS ALONG THE ROUTE. TURN RIGH	S KWA-GOMANE, (D14), PROCEED TILL THE DOCEED PASS THE FOLLOWING LOCATIONS: INSTON POLICE STATION, TURN RIGHT INTO (, TAYLORS HALL, KWA-GEZUBUSO, KWA-VU SISLAER AND PLESSISLAER INDUSTRIAL, M D INTO PINE STREET, TURN LEFT INTO HAV AVELOCK STREET, TURN RIGHT INTO PINE 3 TI INTO CHAPEL STREET, LEFT INTO (M70) L	(P7), ELANDSKOP, ELANDSKOP ROAD, PASS THE ILISAKA, HENLY DAM, PROCEEED INTO (M70),
	RETURN ROUTE	Ξ.		
			HAVELOCK STREET, TURN LEFT INTO BAVE N OPERATE AS PER FORWARD ROUTE ALL	RSTOCK STREET, TURN LEFT ITO RAILWAY
12.5	,	0051036 - 13. GOMANE TO IMPENDLE.		
	FORWARD ROU	TE.		
	PROCEED TILL		1), TILL PROCEED INTO (A1852), THEN CROS IGHT INTO (P130), TURN LEFT INTO MAFAHL	S THE RIVER, TURN LEFT INTO (D1224), ENI STREET, TURN ELFT INTO IMPENDLE TAXI
	RETURN ROUTE	Ξ		
	FORWARD ROU	TE BACK TO NHLABAMKHOSI – GOMANE .		S (P130) INTO (D1351) THEN OPERATE AS PER
12.6	V	ON ON FORWARD ROUTE). 0051025 - GOMANE TO PIETERMARITZBUF	G	
	FORWARD ROU			
	PROCEED TILL	TURN RIGHT INTO (P127), THEN PROCEED	D MAFAHLENI STREET, TURN RIGHT INTO (P	AFAHLENI STREET, TURN LEFT INTO IMPENDLE
	RETURN ROUTE	Ξ.		
		CK TAXI RANK OPERATE AS PER ROUTE (TE ALL THE WAY BACK TO NHLABAMKHO		ANK AND FROM IMPENDLE TAXI RANK FOLLOW
12.7	1	0051026 - INGUGA TO DURBAN.		
	FROM (M70) ED INTO MARKET F CAMPERDOWN, KLOOF, DROP C CROMPTON ST PAVILLION, SHE ROAD, OFFLOAI	ENDALE ROAD, THE PROCEED INTO RING IOAD, PROCEED INTO (N3) FREEWAY (EAS CATO-RIDGE, PEACE VALLEY, TURN LEF FF PASSENGERS ONLY, TURN LEFT INTO REET, TURN LEFT TO REJOIN (M13) FREEN REWOOD, TURN LEFT INTO (M13) BEREA R	ROAD, PROCEED TO MURRAY ROAD, TURN ST BOUND) AND PASS THE FOLLOWING LOC. I INTO (M13) FREEWAY, PROCEED TILL PASS (M31) OLD MAIN ROAD IN PINETOWN, DROF VAY TOWARDS EAST THEN PROCEED LEFT OAD NORTH TO OFF-LOAD ONLY ALONG TH ION, TURN RIGHT INTO MARKET ROAD, TUF	S POLO PONY, HILLCREST TURN OFF, GILLITS, ^o OFF PASSENGERS ONLY, TURN RIGHT INTO INTO (N3) DURBAN, PROCEED, PASS WESTVILLE, IE ROUTE, PROCEED INTO (M13), OLD DUTCH
	RETURN.			
	AND PROCEED	INTO WARWICK AVENUE, PASS MARKET A		URN RIGHT INTO MOORE ROAD, TURN RIGHT PROCEED INTO (N3) FREEWAY (WEST BOUND), RANK TO INGUGA LOCATION.

		transport Department: Transport	GAZETTE LGKZNG38-2022-DEC
	Annual Annual	Province of KwaZulu-Natal	REGION: ALL
12.8	22068722068700	0051029 - IMPENDLE AND DISTRICTS TO UNI	TEBRERG
12.0	FORWARD ROU		
	FROM IMPENDL ROUTE (29), TIL MKHOMAZANA,	E TAXI RANK, TURN RIGHT INTO MAFAHLEN L CROSS INZINGA BRIDGE, TURN RIGHT AN TURN RIGHT INTO (P252), TURN LEFT INTO	II STREET, TURN RIGHT INTO (R130), TURN RIGHT INTO (P127), THE OPERATE AS PER D OPERATE AS PER ROUTE (31) TILL PASS (P247), BROTENI STORE, BUSHSIDE, NGQIYA, (P27), THEN PROCEED INTO (P126) SANI ROAD, PASS HIMEVILLE, TURN LEFT INTO (R617), MAIN ROAD, TURN RIGHT INTO OLD MAIN ROAD TAXI RANK IN UNDERBERG.
	ALTERNATIVE F	IOUTE.	
			0 (D1225), LEADING TO (IMBALIYEZWEIN), TURN LEFT INTO (D1234), LEADING TO SWAMP, TURN LEFT TO REJOIN (P127), THEN OPERATE AS PER ROUTE (33) ALL THE WAY TO
		ERG TAXI RANK SITUATED IN OLD MAIN ROA	AD, TURN LEFT INTO OLD MAIN ROAD, PROCEED STRAIGHT INTO (R617), TURN RIGHT INTO THE WAY BACK TO IMPENDLE DISTRICTS AND IMPENDLE TAXI RANK.
12.9	22068T22068T00	0051030 - INGUGA TO IMPENDLE	
	PRIMARY SCHO QUTSHINI LOCA BRIDGE, PROCE D1228, LEADING LEFT TO REJOIN LEFT TO REJOIN THE FOLLOWIN, S'THUNJWANA,	IOL, OKHALWENI, PROCEED TO EBHALEKISI ITION, CROSS KWA-NGCIVI RIVER, PASS KW EED INTO INTERSECTION OF (D1226 AND D1 TO NTSHIYABANTU (SENZO STORE), THEN N D1226, PROCEED INTO A1880, LEADING TO N (D1226), THEN PROCEED, TURN LEFT INTO G DISTRICTS OR LOCATIONS: EPAYIPINI AN	1884) UP TO KWA XABA STORE, FROM THERE PROCEED INTO (D1227), PASS INGUGA OR FROM OKHALWENI TURN RIGHT INTO (A1881), CROSS QUTSHINI RIVER, PASS IAK. ZUMA, THEN TURN LEFT INTO (D1226), THEN PROCEED TILL CROSS QUTSHINI 227) AT EBHALEKISI (KWA-MHLAKUVANA), THEN CROSS THE RIVER, TURN LEFT INTO I RETURN ALOOMG THE SAME ROAD TILL THE INTERSECTION OF (D1228) AND D1226, TURN O SHALLFISH TO PICK UP AND DROP OFF, THEN RETURN ALONG THE SAME ROAD, TURN O (P127), AT THE INTERSECTION OF (D1226), AND (P127), THEN PROCEED TILL PASSING D D1234, EMBALIYEZWE STORE, KWA – BHENC-BHENCE, KWA-OWBEDE, BRINGTON, TOKOZWENI, WILLOW, TURN LEFT INTO (P130), TURN LEFT INTO MAFAHLENI STREET,
			II STREET, TURN RIGHT INTO (P130), TURN RIGHT INTO (P127), THEN OPERATE AS PER AS PER FORWARD ROUTE BACK TO INGUGA LOCATION
12.10	-	0051032 - SWAMP TO IMPENDLE	
	RIGHT INTO (P1	DPERATE ALONG (A1869), TURN LEFT INTO (27), OR TURN RIGHT INTO (D1225), LEADING O IMPENDLE TAXI RANK	(D1234), THEN PROCEED STRAIGHT ALONG THIS ROAD, TURN RIGHT INTO (P127), OR TURN 5 TO (EMBALIYEZWE – IN), TURN RIGHT INTO (P127), THEN OPERATE AS PER ROUTE (34)
		E TAXI RANK, TURN RIGHT INTO MAFAHLEN TE BACK TO SWAMP	II STREET, TURN RIGHT INTO (P130), TURN RIGHT INTO (P127), THEN OPERATE AS PER
12.11	22068T22068T00	0051033 - EKUKHANYENI TO IMPENDLE	
	FROM EKUKHAN	VENI MISSION, OPERATE ALONG (D1221), 1	TURN RIGHT (P127), THEN OPERATE AS PER ROUTE (34) TO IMPENDLE TAXI RANK
	FROM IMPENDL FORWARD ROU	E TAXI RANK, TURN RIGHT INTO MAFAHLEN TE BACK TO EKUKHANYENI	II STREET, TURN RIGHT INTO (P130), TURN RIGHT INTO (P127), THEN OPERATE AS PER
12.12	22068T22068T00	0051034 - COME & SEE TO IMPENDLE	
	FROM COME &	SEE LOCATION, OPERATE ALONG (D1350), 7	URN RIGHT INTO (P127), THEN OPERATE AS PER ROUTE (34) TO IMPENDLE TAXI RANK.
	RETURN ROUTE	5	
		E TAXI RANK, TURN RIGHT INTO MAFAHLEN TE BACK TO COME AND SEE. (NO RESTRIC	II STREET, TURN RIGHT INTO (P130), TURN RIGHT INTO (P127), THEN OPERATE AS PER TION ON FORWARD AND RETURN ROUTE).
12.13	22068T22068T00	0051035 - SMILO-BAR TO IMPENDLE	
	FORWARD ROU	TE	
	INTERSECTION	OF (D14) AND (A1886), TURN RIGHT INTO (D	NTO (A1886), LEADING TO KWA-PHINDANGENE, RETURN ALONG THE SAME ROAD TILL THE 14), LEADING TO S'THUNJWANA, TURN RIGHT INTO (P127), OR AT THE INTERSECTION OF AFTER KWA-KHETHA BRIDGE, OPERATE AS PER ROUTE (34) TO IMPENDLE TAXI RANK.
	RETURN ROUTE	<u> </u>	
	FORWARD ROU	TE BACK TO SMILO - BAR (NO RESTRICTIO	II STREET, TURN RIGHT INTO (P130), TURN RIGHT INTO (P127), THEN OPERATE AS PER N ON FORWARD AND RETURN ROUTE)
12.14		0051037 - NOVUKA TO IMPENDLE	
		LOCATION OPERATE ALONG (P131), TURN I RANK TO PICK UP AND DROP OFF PASSEN	RIGHT INTO (P130), PROCEED TILL TURN RIGHT INTO MAFAHLENI STREET, TURN LEFT INTO GERS
	FROM IMPENDL NOVUKA LOCAT		I STREET, TURN LEFT INTO (P130), THEN OPERATE AS PER FORWARD ROUTE BACK TO
12.15	22068T22068T00	0051031 - INZINGA TO IMPENDLE	
	TURN RIGHT IN PROCEED STRA THE FOLLOWING STRAIGHT ALON	TO (P129), AT THE INTERSECTION OF (A189 AIGHT INTO (A1887), LEADING TO PANINKUK G LOCATIONS: EMAROMENI, NXAMALALA TH	HEN TURN LEFT INTO (A1897), TURN RIGHT INTO (P129) AT THE INTERSECTION OF (A1897, 1) AND (P129), THEN PROCEED, TURN LEFT INTO (A1890), LEADING THE ESKHALENI, HU AND KWA-NZAMA STORE, PROCEED TILL TURN RIGHT TO REJOIN (P129), THEN PASS RIBAL COURT, NXAMALALA CLINIC AND LAGAJU SECONDARY SCHOOL, THE PROCEED 9) AND (P127), PRIOR TO CROSS INZINGA BRIDGE, THEN PROCEED STRAIGHT INTO (P127) KI RANK
	FROM IMPENDL FORWARD ROU	E TAXI RANK, TURN RIGHT INTO MAFAHLEN TE BACK TO IZINGA LOCATION.	II STREET, TURN RIGHT INTO (P130), TURN RIGHT INTO (P127), THEN OPERATE AS PER

2		transport Department: Transport Province of KwaZulu-Natal		GAZETTE LGKZNG38-2022-DEC REGION: ALL
1)	Application Num	per: APP0147851	2)	Gazette Number: LGKZNG38-2022-DEC
3)	Applicant: At At ID NO. 2003/0417 Association: NOT	45/23	4)	Applicant Address: P O BOX 63370 DAWNCREST VERULAM KWA-ZULU NATAL 4339
5)	Existing Licence ID NO. NOT APPL	Holder: NOT APPLICABLE ICABLE	6)	Existing Licence Holder Address: NOT APPLICABLE
7)	Type of application	on: NEW OPERATING LICENCE	8)	Operating Licence Number: LGKZN1505000180
9)	Vehicle Type: BU	S	10)	1 X 62 (SEATED) + 27 (STANDING)
11)	Region: ETHEKW	'ENI AND ILEMBE		
12.1	from no 1 sunbird p	121136 - charter service and their personal affects lace ,dawncrest in verulam ,Durban to pre-arrANGE 'S WITHIN THE REPUBLIC OF SOUTH AFRICA A	E PICK UP POINTS V	VITHIN THE PROVINCE OF KWA-ZULU NATAL AND FROM SUCH

K		transport		CAZETTE		
25		transport Department:		GAZETTE		
2		Transport		LGKZNG38-2022-DEC		
	AND AND A DESCRIPTION OF A DESCRIPTION O	Province of KwaZulu-Natal		REGION: ALL		
1)	Application Num	nber: APP0147858	2)	Gazette Number: LGKZNG38-2022-DEC		
3)	Applicant: FA M ID NO. 55083155		4)	Applicant Address: P.O. BOX 1851		
		DNGOMA TAXI ASSOCIATION		NONGOMA		
				3950		
5)	Existing Licence ID NO. NOT APP	e Holder: NOT APPLICABLE PLICABLE	6)	Existing Licence Holder Address: NOT APPLICABLE		
7)	Type of applicat	tion: NEW OPERATING LICENCE	8)	Operating Licence Number: LGKZN0803000328		
9)	Vehicle Type: M	INIBUS	10)	1 X 15 (SEATED) + 0 (STANDING)		
11)	Region: ZULULA	AND				
12.1	220761220761000	50374 - CHARTER SERVICE				
		FROM NONGOMA TAXI RANK WITHIN THE PROVINCE OF KZN ONLY. NO PICKING UP OR SETTING DOWN OF PASSENGERS EN ROUTE.				
12.2		51383 - NONGOMA TO MAHHASHINI				
	FROM LOCAL TAXI RANK IN NONGOMA TURN (R) TO MAIN ROAD AND TAKE (L) ALONG ROAD R618 TO NGOMI AREA, AT NHLOPHENKULU AREA TURN (R) ALONG ROAD R66. AT MSHANELO AREA TURN (L) ON ROAD D1817 TO ESIQOKOLWENI AREA AND RETURN ALONG THE SAME ROUTE TO ROAD TO R618 AND PROCEED TO MAHHASHINI AREA TURN (L) ALONG ROAD D1820 WHERE COMMUNITY RANK IS PASSENGERS WILL BE OFF-LOADED AND PICKED UP BACK TO NONGOMA ALONG THE SAME ROUTE (PICK AND DROP IS MADE ALL THE WAY).					
12.3	22076l1205GJ10	151381 - NONGOMA TO JOHANNESBURG				
	FROM NONGOMA TAXI RANK TURN LEFT AT JUNCTION ALONG ROAD R618 PROCEED STRAIGHT ALONG THE MAIN ROAD PASS NGOME BEFORE VRYHIED TURN LEFT INTO ROAD R69 AND CROSS OVER R34 AND REACH T JUNCTION TAK LEFT ON ROAD R33 TO DUNDEE. AT BLOOD RIVER TURN RIGHT TO ROAD R34 PROCEED STRAIGHT ALONG THE MAIN ROAD PASS UTRECHT (NO PICK OR DROP) AND PROCEED TO NEWCASTLE T JUNCTION TURN RIGHT ALONG N11 PROCEED STRAIGHT TO VOLKRUST AS OUR REFRESTMENT POINT (NO PASSENGERS TO BE PICKED UP) AND PROCEED TO THE ROBOTS TURN LEFT ALONG ROAD R23 TO HEILDELBERG PROCEED STRAIGHT ALONG THE MAIN ROAD PAST BELFOUR (DROP CAN BE MADE AT BELFOUR NO PICK UPS) AND PROCEED BEFORE REACHING HEILDELBERG CROSS OVER N3 SUBWAY AND TURN RIGHT ENTERING N3 HIGHWAY TO JOHANNESBURG PROCEED STRAIGHT ALONG THE MAIN ROAD PASS BOKSBURG REACHING VOSLOORUS (NO PICK OR DROP IS MADE) AND EXIT LEFT ROAD M2 TO THE CITY, WHEN IN TOWN LEFT FROM M2 AND TAKE RISSIK STREET AND TURN RIGHT AT THE ROBOTS TURN RIGHT ALONG THE SAME WANDERERS STREET AND TURN LEFT TURN LEFT TO THE TAXI CITY AS OUR DESTINATION, LOAD WILL BE TAKEN AND RETURN ALONG THE SAME ROUTE, NO DROP WILL BE MADE UNTIL REACHING ROMA MAGISTERIAL DISTRICT.					
12.4	22076l22076l001	51385 - NONGOMA TO NJOKWE				
		NG D 1860 TO MADUMA AREA AND REACH ROAD		MBANWENI, TURN LEFT ALONG ROAD P234. AT NGXONGWANE AREA FT VIA KWA-VILANE RETURNING BACK TO ROAD R618 BACK TO		
				ALONG ROAD D1813 TO ESIBONELO AREA, AND RETURN TO OMMUNITY TAXI STOP AND RETURN ALONG THE SAME ROUTE.		
		TURN RIGHT ALONG ROAD D1814 VIA SINQAND		D NJOKWE AREA WHERE THE TAXI STOP IS. ON RETURN, FROM JOIN ROAD D1815 FROM SOVANE AREA AND JOIN ROAD P234 TO		
	(PICK AND DRO	P WILL BE MADE ALL THE WAY).	A, TURN LEFT ALON	ONG ROAD D1815 TO SOVANE AND RETURN ALONG THE SAME ROAD		
12.5	22076I1205CN10	151387 - NONGOMA TO VOSLOORUS.				
	VRYHEID TURN TURN RIGHT IN JUNCTION TURI PROCEED TO R PICK UPS) ON P BE DROPPED O STREET AND CF	FROM NONGOMA TAXI RANK TURN LEFT AT JUNCTION ALONG ROAD R618 PROCEED STRAIGHT ALONG THE MAIN ROAD PASS NGOME BEFORE VRYHEID TURN LEFT INTO ROAD R69 AND CROSS OVER R34 REACHING T JUNCTION TAKE LEFT ALONG ROAD R33 TO DUNDEE AT BLOOD RIVER TURN RIGHT INTO ROAD R34 PROCEED STRAIGHT ALONG THE MAIN ROAD PASS UTRECHT (NO PICK UP OR DROP) AND PROCEED TO NEWCASTLE T JUNCTION TURN RIGHT ALONG N11 PROCEED STRAIGHT TO VOLKRUST AS OUR REFREHMENT POINT (NO PASSENGERS WILL BE PICKED UP) AND PROCEED TO ROBOTS TURN LEFT ALONG ROAD R23 TO HEIDELBURG PROCEED STRAIGHT TO BELFOUR (DROP CAN BE MADE AT BELFOUR, NO PICK UPS) ON PROCEEDING JUST BEFORE HEIDELBURG CROSS OVER N3 SUBWAY, DROP CAN BE MADE AT HEILDELBURG IF NO PASSENGERS TO BE DROPPED OFF, TURN RIGHT AND ENTER N3 HIGHWAY TO JOHANNESBURG. AT BOKSBURG VOLKRUST TURN LEFT ALONG BARRY MARIAN STREET AND CROSS OVER TO ROBOTS TO THE APPROVED TAXI RANK AND RETURN WITH A LOAD ALONG THE SAME ROUTE (NO PICK UPS TO BE MADE ON THE WAY BACK).				
12.6	22076l21004R10	050355 - NONGOMA TO DURBAN				
	MELMOTH (NO I ESHOWE TOWN PASS GINGINDL PASS THROUGH TO DURBAN INT REACHING WAF	DROP OR PICK UP WILL BE MADE). PROCEED INT I TURN LEFT TO TOTAL GARAGE (WHICH IS REFF OVU (NO DROP OR PICK UP WILL BE MADE), ANL H UMVOTI PLAZA AND PASS BALLITO AND TURN I O ORDINANCE ROAD, TURN LEFT INTO SOLDIER WI/CK AVENUE, TURN RIGHT AND (DROP CAN BE	FO R34 AND PASS I RESHMENT AREA. I D PROCEED TO DC INTO RIGHT INTO N RS WAY (DROP OFF E MADE AT MARKE	OAD INTO R66, PROCEED ALONG R66 AND PASS ULUNDI AND S NDUNDULU AND TURN RIGHT INTO R66 AND PASS ESHOWE. FROM . NO DROP OR PICK UP WILL BE MADE). PROCEED ALONG R66 AND OKODWENI N2 ON-RAMP TURN RIGHT AND JOIN N2 TOLL ROAD, . M4 (DROP MAY BE MADE, NO PICKUPS), AND PROCEED ALONG M4 -FF AT THE KINGS GATE), TURN RIGHT INTO LEOPOLD ROAD ET, NO PICK-UPS. PROCEED TO ALBERT ROAD AND TURN RIGHT TO RANK. OFF LOAD, LOAD AND RETURN ALONG THE FORWARD ROUTE		
	UMVOTI PLAZA	ED TAXI RANK IN NONGOMA FOLLOW ROUTE AS	IMNGENI ROAD, TU	E UP TO BALLITO, PROCEED ALONG N2 TOLL ROAD THROUGH URN LEFT AND DROP OFF AT THE DURBAN STATION, PROCEED TO AILED ABOVE.		
	ENGEN GARAGE	ED TAXI RANK IN NONGOMA, PROCEED TO N2 TO	ICE ROAD (DROP V	IG LEFT INTO N3. PROCEED ALONG N3, EXIT TO M13. DROP-OFF AT WILL BE MADE AT GREY STREET), PROCEED TO AN APPROVED		

		transport		GAZETTE
245		•		
- Sh		Department: Transport	L	GKZNG38-2022-DEC
	ANNUAL ANNU	Province of KwaZulu-Nata	I F	REGION: ALL
12.7	22076l2202BQ10	0050359 - NONGOMA TO NEWCASTLE		
	TO R33 ALONG CAN BE MADE C	VRYHEID. PROCEED ALONG R33 AND DNLY). PROCEED ALONG R34 AND PAS	PROCEED ALONG R618 TO NGOME (DROP ONLY), AN BLOOD RIVIER T-JUNCTION TURN RIGHT INTO R34 F S OSIZWENI AND MADADENI (NO DROP ONLY) AND F RN ALONG THE FORWARD ROUTE IN REVERSE.	PROCEED ALONG R34 TO UTRECHT (DROP
12.8	22076l2207J510	050360 - NONGOMA TO VRYHEID		
			PROCEED ALONG R618 TO NGOME (DROP CAN BE M TAXI RANK. OFFLOAD, LOAD AND RETURN ALONG F	
12.9	220761220761000	050361 - NONGOMA TO PONGOLA		
	MAGUDU ALON	IA TAXI RANK, TURN RIGHT INTO R66, G R66, AT THE T JUNCTION TURN LEF⊺ -LOAD, LOAD AND RETURN ALONG FO	PROCEED ALONG R66 AND PASS MAHLANGASI (DRC TALONG N2 ROAD, ENTERING TOWN, AND TURN RIG RWARD ROUTE IN REVERSE.	OP CAN BE MADE), AND PROCEED TO THE APPROVED TAXI RANK IN
12.10	22076l22077Z10	050362 - NONGOMA TO MKHUZE		
	LEFT ALONG P2	234, AND PASS EKUTHOKOZENI (PICK MKHUZE MAIN ROAD AND TURN LEFT	AD AND PROCEED TO THE JUNCTION AND TAKE RIG -UPS IS MADE SUBJECT TO CONDITION 5 BELOW), P - TO APPROVED TAXI RANK AT MKHUZE. OFFLOAD A	ROCEED ALONG P234 TO N2 AND CROSS
12.11	22076l2207XJ10	050363 - NONGOMA TO EMPANGENI		
	(NO PICK AND D MADE, NO PICK	DROP MADE), PROCEED TO MATUBATU	N ROAD AT THE JUNCTION TURN RIGHT ALONG R618 JBA, AT THE N2 JUNCTION, TURN RIGHT INTO N2 ANI INGENI AND DROP OFF ONLY PASSENGERS AT 'B' R/ REVERSE.	D PROCEED TO RICHARDS BAY (DROP IS
	WILL BE MADE	A TAXI RANK, TURN RIGHT ALONG R6	6 AND PASS ULUNDI (NO PICK OR DROP) AND PROC NDULU (DROP ONLY), AND PROCEED ALONG R34 TO VARD ROUTE IN REVERSE.	
12.12	220761220761000	050365 - NONGOMA TO UMFOLOZI		
	L428 TO EZIMPI D1819 TO KWA- D1818 AND PRC PHANGODE ANI	SINI AREA (DROPPING ONLY) AND RET MINYA AREA, INTO R618, TURN RIGHT DCEED TO KWAMPUNZA AREA AND RE D RETURN TO R66. PROCEED ALONG I	CHT INTO R66, PROCEED ALONG R66 AND PASS HOL URN TO R66, PROCEEDING ALONG R66 TO DENGE A TO NONGOMA TOWN 2 INTO R66 AND PROCEED TO TURN TO R66. PROCEED ALONG R66 TO ESIGANGEN R66 TO MFEMFENI AREA, TURN LEFT INTO P703 TO N ND TO MFOLOZI APPROVED TAXI RANK AND RETURN	AREA (DROP ONLY), TURN RIGHT INTO KWA-GOMONDO AREA, TURN LEFT ALONG II AREA AND TURN RIGHT INTO D1821 TO JATHENI AREA AND UKHUKHO AND RETURN
12.13	220761220761000	050366 - NONGOMA TO MAPHOPHOMA		
	LEFT INTO D185 PASS MPUMALA BACK INTO D18	55 TO EKUVUKENI AREA AND RETURN ANGA AREA AND RETURN BACK INTO I 10. PROCEED ALONG D1810 AND PAS	T INTO MAIN ROAD, INTO ESIKHALENI AREAS TURN BACK INTO D1810. PROCEED ALONG D1810 AND TUF D1810. PROCEED ALONG D1810 AND TURN LEFT INTO S HLAMBANYATHI AREA, INTO R618 AND PASS HLAE V ALONG THE FORWARD ROUTE IN REVERSE.	RN RIGHT INTO D1853 TO SHELEZA AND D D1903 TO DABHAZI AREA AND RETURN
12.14	220761220761000	050367 - NONGOMA TO BUXEDEN		
	FROM APPROVI R618. AT ODUSI MAIN ROAD.	ED TAXI RANK IN NONGOMA, INTO R61 HWINI AREA TURN RIGHT INTO D1856	8, AT ESIPHAMBANWENI TURN RIGHT INTO D1801 TC TO ESIDINSINI AND PASS NJAMPELA AREA INTO D18	D ESIKHOKHWANENI, TURN RIGHT INTO 10, TURN RIGHT INTO R66 INTO NONGOMA
	TO R618 AND PI	ED TAXI RANK IN NONGOMA UP TO R6	18 PROCEED TO DUSHWINI, TURN LEFT INTO D1857 JRN LEFT INTO D2032 TO MTHWADLANA AREA AND F RWARD ROUTE IN REVERSE.	
12.15	220761220761000	050368 - NONGOMA TO USUTHU		
			T INTO R66, AT ESIGANGENI AREA TURN RIGHT TO I LOAD AND RETURN ALONG THE FORWARD ROUTE I	

		transport Department: Transport Province of KwaZulu-Natal		GAZETTE LGKZNG38-2022-DEC REGION: ALL
1)	Application Nur	nber: APP0147863	2)	Gazette Number: LGKZNG38-2022-DEC
3)	Applicant: Q SH ID NO. 5003205 Association: IZI		4)	Applicant Address: P O BOX 229 IZINGOLWENI WARD 35
5)	Existing Licenc ID NO. NOT APP	e Holder: NOT APPLICABLE PLICABLE	6)	8110 Existing Licence Holder Address: NOT APPLICABLE
7)	Type of application	tion: NEW OPERATING LICENCE	8)	Operating Licence Number: LKNKZN0128217
9)	Vehicle Type: M	IINIBUS TAXI	10)	1 X 9-16 (SEATED) + 0 (STANDING)
11)	Region: UGU-O	GWINI		
12.1	2209WC2209WC	00050609 - IZINGOLWENI TO GCILIMA BAMBULA		
		ED TAXI RANK IN IZINGOLWENI, INTO P284. PROCEED A GCILIMA TAXI RANK, OFFLOAD, LOAD AND RETURN AL(NTO APPROVED TAXI RANK BAMBULA TAXI RANK, TURN LEFT TO WARD ROUTE IN REVERSE.
12.2		0050681 - IZINGOLWENI TO CHIBINI		
		ED TAXI RANK IN IZINGOLWENI TURN RIGHT INTO P284 & THE FORWARD ROUTE IN REVERSE.	,INTO N2,TUR	N LEFT INTO P58, TO CHIBINI TAXI RANK. OFF LOAD, LOAD AND
12.3	21008S21004R1	0050684 - IZINGOLWENI TO DURBAN		
	FROM APPROVI RANK. OFFLOAI	ED TAXI RANK IN IZINGOLWENI, TURN LEFT INTO N2-22 D, LOAD AND RETURN ALONG THE FORWARD ROUTE IN	, AND TURN L N REVERSE.	EFT INTO M4. PROCEED ALONG M4 TO DURBAN APPROVED TAXI
12.4	21008S21008S0	0050687 - IZINGOLWENI TO EDEN STORE		
	FROM IZINGOLV REVERSE.	VENI TAXI RANK TAKE P284 TO EDEN STORE APPROVE	ED TAXI RANK	. OFFLOAD, LOAD AND RETURN ALONG THE FORWARD ROUTE IN
12.5	21008S21008S0	0050709 - IZINGOLWENI RURAL TO HARDING		
		VENI TAXI RANK TURN LEFT TO N2-22.PROCEED ALON(TE IN REVERSE.	g N2-22 INTO	HARDING TAXI RANK.OFFLOAD, LOAD AND RETURN ALONG THE
12.6	21008S21008S0	0050719 - IZINGOLWENI TO MARGATE		
	FROM IZINGOLV ROUTE.	VENI TAXI RANK TAKE P284 AND TURN LEFT TO P732 A	ND STRAIGH	T TO MARGATE TAXI RANK AND RETURN ALONG THE SAME
12.7		0050732 - FROM IZINGOLWENI TAXI RANK TAKE P284, T A THE FORWARD ROUTE IN REVERSE.	URN LEFT TO	9 P57 ROAD AND INTO BIZANA TAXI RANK. OFFLOAD, LOAD AND
12.8	21008S21008S0	0050736 - IZINGOLWENI TO ORIBI FLATS		
	FROM IZINGOLV	VENI TAXI RANK TURN TO N2-22 ORIBI FLATS AND RET	URN ALONG	THE SAME ROUTE.
12.9	21008S2100HE1	0050765 - IZINGOLWENI TO PORT SHEPSTONE TAXI RA	NK.	
	FROM IZINGOL		2 STRAIGHT 1	HROUGH TO PORT SHEPSTONE TAXI RANK AND RETURN ALONG
12.10	21008S21008S0	0050769 - IZINGOLWENI TO THONJENI / MAHLABATHINI		
	FROM IZINGOL	VENI TAXI RANK, TURN LEFT TO N2-22, TURN RIGHT TO	D860 TO TH	ONJENI / MAHLABATHINI AND RETURN ALONG THE SAME ROUTE.
12.11	21008S21008S0	0050773 - IZINGOLWENI TO THUNGWA TAXI RANK.		
		FROM IZINGOLWENI TAXI RANK TURN LEFT TO N2-22, TURN RIGHT TO D1084 TO THUNGWA TAXI RANK. OFFLOAD, LOAD AND RETURN ALONG THE FORWARD ROUTE IN REVERSE.		

		transport		GAZETTE	
2		Department:			
		Transport Province of KwaZulu-Natal		REGION: ALL	
1)	Application Nun	iber: APP0147870	2)	Gazette Number: LGKZNG38-2022-DEC	
3)	Applicant: DN Z ID NO. 80042255	WANE	2) 4)	Applicant Address: P.O. BOX 534 GLENCOE	
5)	Existing Licence ID NO. 77102454	Holder: MD MPUNGOSE 46080	6)	3000 Existing Licence Holder Address: P O BOX 1264 DANDEE KWAZULU-NATAL 3000	
7)	Type of applicat	ion: NORMAL TRANSFER	8)	Operating Licence Number: LGKZN0203000109	
9)	Vehicle Type: M		10)	1 X 15 (SEATED) + 0 (STANDING)	
11)	Region: UMZIN				
12.1					
	FROM DUNDEE TAXI RANK TURN RIGHT INTO SMITH STREET, PROCEED ALONG SMITH STREET, TURN RIGHT INTO VICTORIA STREET (R68), PROCEED ALONG VICTORIA STREET (R68), FOLLOW R68/R33, TURN RIGHT INTO R68 FOLLOW R68 TO NQUTHU, TURN RIGHT AT NQUTHU (R68/P54), ACROSS P54 INTO P36/2, PROCEED ALONG P36/2 TURN LEFT INTO NQUTU TAXI RANK, OFFLOAD, LOAD AND ALONG THE FORWARD ROUTE IN REVERSE.				
	CONDITIONS / RESTRICTIONS THE PICKING UP AND SETTING DOWN OF PASSENGERS ON THIS ROUTE MUST BE CONDUCTED STRICTLY AND IN ACCORDANCE WITH AGREEMENT BETWEEN DUNDEE TAXI ASSOCIATION AND NQUTHU TAXI ASSOCIATION DATED 2006. 01. 03. THE ROUTE MAY ONLY BE ALLOCATED TO THOSE MEMBERS AND VEHICLE FOR WHICH SPECIFICALLY APPLICATION HAVE BEEN MADE AND APPROVED BY THE BOARD.				
12.2	21004P2207CF00	047599 - DUNDEE TO ANNIEVILLE			
	ALTERANTIVE 1 FROM DUNDEE TAXI RANK TURN RIGHT INTO SMITH STREET, PROCEED ALONG SMITH STREET, TURN RIGHT INTO VICTORIA STREET (R68), PROCEED ALONG VICTORIA STREET (R68), TURN RIGHT INTO KARL LANDMAN STREET, PROCEED ALONG KARL LANDMAN STREET, FOLLOW R68 TURN RIGHT INTO R621 PROCEED ALONG R621 TO HATTINGSPRUIT, FOLLOW R621 TO DANNHAUSER, FOLLOW R621, TURN RIGHT INTO P38, PROCEED ALONG P38 TO ANNIEVILLE, KWAMDAKANE TAXI RANK, OFFLOAD, LOAD AND RETURN ALONG THE FORWARD ROUTE IN REVERSE.				
	CONDITIONS: NO	D PICK UP ALLOWED AT ANNIVILLE AS PER THE INS	TRUCTION OF E	UNDEE TAXI ASSOCIATION.	
	PROCEED ALON STREET, PROCE	G VICTORIA STREET (R68), TURN LEFT INTO BROW	NING STREET, F	IITH STREET, TURN RIGHT INTO VICTORIA STREET (R68), 'ROCEED ALONG BROWNING STREET, TURN RIGHT INTO UNION ICEED ALONG ARGYLL STREET TO P272 FOLLOW P272 TO WARD ROUTE IN REVERSE.	
12.3	ALTERNATIVE 1 (R68), PROCEEE FOLLOW R68, TI INTO N11, FOLLO FOLLOW R34 TC INTO N3, FOLLO (R21/MET43), PF WITH N3, TO N1	ALONG VICTORIA STREET (R68), TURN RIGHT INTC JRN RIGHT INTO R621, FOLLOW TO N11 TO HATTING WW N11 TO NEWCASTLE, PROCEED THOUGH NEWC VREDE, FOLLOW R34 TO CORNELIA (R103), FOLLO W N3 TO HEIDELBERG, PROCEED AND ALONG N3 TI OCEED TO BOKSBURG/VOSLOORUS TAXI RANK PR) KARL LANDMA GSPRUIT, FOLLC XASTLE TURN LE W R103, FOLLO O VOSLOORUS, OCEED ALONG	CEED ALONG SMITH STREET, TURN RIGHT INTO VICTORIA STREET N STREET, PROCEED ALONG KARL LANDMAN STREET (R68), W R621 TO DANNHAUSER, FOLLOW R621 TO N11, TURN RIGHT FT INTO R34 TOWARD (MEMEL), PROCEED ALONG R34 TO MEMEL, W R103 TO VILLIERS, PROCEED ALONG R103 AND TURN RIGHT PROCEED WITH N3 OFF RAMP INTO BARRY MARAIS ROAD BARRY MARAIS ROAD (R21/MET 43) ON RAMP, INTO N3, PROCEED RMISTON RAILWAY STATION TAXI RANK, OFFLOAD, LOAD AND	
	ALTERNATIVE FROM DUNDEE TAXI RANK PROCEED AS PER ROUTE 14.1 ABOVE UP TO NEWCASTLE. BYPASS NEWCASTLE AND PROCEED ALONG N11 TO VOLKSRUS INTO LAINGSNEK STREET, PROCEED ALONG LAINGSNEK STREET, TURN LEFT INTO JOUBERT STREET, PROCEED ALONG JOUBERT STREET, TURN RIGHT INTO DAN PIENAAR STREET (R543), PROCEED ALONG DAN PIENAAR STREET, TURN RIGHT INTO R23, FOLLOW R23 TO STANDERTON (BOTHA STREET), PROCEED ALONG BOTHA STREET, TURN LEFT INTO LOMBAARD STREET, PROCEED ALONG LOMBAARD STREET, TURN LEFT INTO KROG STREET, PROCEED ALONG BOTHA STREET, TURN LEFT INTO LOMBAARD STREET, PROCEED ALONG LOMBAARD STREET, TURN LEFT INTO KROG STREET, PROCEED ALONG KROG STREET, EXIT STANDERTON ON R23, FOLLOW R23 PAST GREYLINGSTAD, FOLLOW R23 PAST BALFOUR, FOLLOW R23 TO HEIDELBERG, AT HEIDELBERG TURN RIGHT INTO N3 TOWARDS JOHANNESBURG, FOLLOW N3 TO VOSLOORUS, PROCEED WITH N3 OFF RAMP INTO BARRY MARAIS ROAD (R21/MET43), PROCEED TO BOKSBURG/VOKSLOORUS TAXI RANK, PROCEED ALONG BARRY MARAIS ROAD (R21/MET 43), ONRAMP INTO N3, PROCEED WITH N3 TO N17 INTERCHANGE, PROCEED WITH N3 RIGHT TO GERMISTON (N17 EAST), PROCEED WITH N17 OFF RAMP INTO OLIVIER ROAD (M53), PROCEED WITH M53 TO GERMISTON RAILWAY STATION TAXI RANK, OFFLOAD, LOAD AND RETURN ALONG THE FORWARD ROUTE IN REVERSE.				
12.4	21004P21003Q10	0047348 - DUNDEE TO POMEROY (VIA HELPMEKAAR	?)		
	PROCEED ALON R33 TO POMERO	G VICTORIA STREET, LEFT INTO WILSON STREET (I	R33), PROCEED	ITH STREET, TURN RIGHT INTO VICTORIA STREET (R68), ALONG WILSON STREET, FOLLOW R33 TO HELPMEKAAR, FOLLOW E STREET, TURN LEFT INTO POMEROY TAXI RANK AND RETURN	
12.5	21004P2100F510	047349 - DUNDEE TO DANNHAUSER			
	PROCEED ALON R621, PROCEED	G VICTORIA STREET (R68), TURN INTO KARL LAND	MAN, PROCEED O DANNHAUSEF	IITH STREET, TURN RIGHT INTO VICTORIA STREET (R68), ALONG KARL LANDMAN STREET, FOLLOW R68 TURN RIGHT INTO I, ACROSS THE BRIDGE INTO DANNHAUSER, TURN LEFT INTO MAIN RN ALONG THE FORWARD ROUTE IN REVERSE.	
12.6	21004P2100FF10	047594 - DUNDEE TO LADYSMITH			
	PROCEED ALON R614, PROCEED N11 STRAIGHT T RIGHT INTO ILLI CROWSHAW RC	G VICTORIA STREET (R68), TURN RIGHT INTÓ KARL ALONG R614, TURN LEFT INTO R602, PROCEED ALI O NEWCASTLE ROAD, PROCEED ALONG NEWCAST NG STREET TAXI RANK, OFFLOAD ONLY. PROCEED	LANDMAN STR ONG R602, TURI ILE ROAD, TURN ALONG ILLING S TT INTO LYELL F	IITH STREET, TURN RIGHT INTO VICTORIA STREET (R68), EET, PROCEED ALONG KARL LANDMAN STREET, TURN LEFT INTO N LEFT INTO N11, FOLLOW N11 TO LADYSMITH, PROCEED ALONG I LEFT INTO WILLIS STREET, PROCEED WILLIS STREET, TURN STREET, TURN RIGHT INTO ALFRED STREET, TURN LEFT INTO IOAD, PROCEED ALONG LYELL ROAD, AND TURN LEFT INTO TE IN REVERSE.	

		transport Department: Transport Province of KwaZulu-Natal	GAZETTE LGKZNG38-2022-DEC REGION: ALL
	SAME SAME		
12.7	21004P2100FF10	0047595 - DUNDEE TO SITHEMBILE TOWNS	SHIP, GLENCOE
	PROCEED ALON R614, PROCEED	IG VICTORIA STREET (R68), TURN RIGHT I	ET, PROCEED ALONG SMITH STREET, TURN RIGHT INTO VICTORIA STREET (R68), NTO KARL LANDMAN STREET, PROCEED ALONG KARL LANDMAN STREET, TURN LEFT INTO INTO BIGGAR STREET OR UITHOEK STREET, ACROSS MAIN STREET TO SITHEMBILE, UTE IN REVERSE.
12.8	21004P2100BF10	0047596 - DUNDEE TO NKANDLA	
	PROCEED ALON	G VICTORIA STREET (R68), FOLLOW R68/	EET, PROCEED ALONG SMITH STREET, TURN RIGHT INTO VICTORIA STREET (R68), R33, TURN RIGHT INTO R68 FOLLOW R68 TO NQUTHU, TURN RIGHT AT NQUTHU (R68), RIGHT INK, OFFLOAD, LOAD, AND RETURN ALONG THE FORWARD ROUTE IN REVERSE.
12.9	21004P21004Q00	0047605 - DUNDEE TO JOHANNESBURG:	
	JOHANNESBUR STREET, PROCE STREET, TURN I INTO WANDERE FORWARD ROU ALTERNATIVE R N3 TOWARDS JO PROCEED WITH COMMISSIONEF TURN LEFT INTO REVERSE.	G, TURN RIGHT INTO M2, PROCEED WITH EED WITH END STREET OFFRAMP INTO AI LEFT INTO COMMISSIONER STREET (R24) RS STREET, TURN LEFT INTO NOORD STI TE IN REVERSE. OUTE 2: FROM DUNDEE TAXI RANK PROC DHANNESBURG, FOLLOW N3 TO JOHANNI SIEMERT ROAD, INTO END STREET, INTO STREET (R24), TURN RIGHT INTO RISSIK D NOORD STREET (JOHANNESBURG RAIL	PROCEED AS PER ROUTE ABOVE UP TO N3 AT HEIDELBERG, FOLLOW N3 TO M2 OFFRAMP INTO SIEMERT ROAD (M31), PROCEED WITH SIEMERT ROAD, INTO END IDERSON STREET, PROCEED WITH ANDERSON STREET, TURN RIGHT INTO NUGGET TURN RIGHT INTO RISSIK STREET (M9), TURN RIGHT INTO DE VILLIERS STREET, TURN LEFT REET (JOHANNESBURG RAILWAY TAXI RANK), OFFLOAD, LOAD AND RETURN ALONG THE EED AS PER ROUTE ABOVE UP TO N3 AT HEIDELBERG. AT HEIDELBERG TURN RIGHT INTO SBURG, TURN RIGHT INTO M2, PROCEED WITH M2 OFFRAMP INTO SIEMERT ROAD (M31), ANDERSON STREET, TURN RIGHT INTO NUGGET STREET, TURN RIGHT INTO STREET (M9), TURN RIGHT INTO DE VILLIERS STREET, TURN RIGHT INTO STREET (M9), TURN RIGHT INTO DE VILLIERS STREET, TURN LEFT WANDERERS STREET, NAY STATION TAXI RANK), OFFLOAD, LOAD AND RETURN ALONG FORWARD ROUTE
12.10	FROM DUNDEE PROCEED ALON PROCEED ALON PROCEED ALON PROCEED ALON PROCEED TO CI PIETERMARITZE RIGHT INTO JAB STREET TO CHU	IG VICTORIA STREET (R68), TURN RIGHT I IG R614, TURN LEFT INTO R602, FOLLOW IG R602, TURN LEFT INTO N11, FOLLOW N DLENSO, BYPASSING COLENSO, TURN LE IURG, TURN RIGHT AT BHAMBATHA (GRE	EET, PROCEED ALONG SMITH STREET, TURN RIGHT INTO VICTORIA STREET (R68), NTO KARL LANDMAN STREET, PROCEED ALONG KARL LANDMAN, TURN LEFT INTO R614, 8602 TO WASBANK, FOLLOW R602 TO WESSESNEK, FOLLOW R602 TO ELANDSLAAGTE, 11 TO LADYSMITH, TURN LEFT INTO P32, TURN RIGHT INTO P325, PROCEED TO P544, FT INTO R103, PROCEED TO FRERE, TURN LEFT INTO N3, PROCEED WITH N3 TO (TOWN ROAD) INTO CHURCH STREET, TURN LEFT INTO MASUKWANA (EAST STREET), TURN INTO BOSHOFF STREET, TURN LEFT INTO PIET-MARITZ STREET, TURN LEFT INTO PINE
	JABU NDLOVU (I TERMINAL NO1	LOOP) STREET, RIGHT INTO BOSHOFF ST (CHURCH / PINE) (KPC0031), AND RETURN	WN ROAD) INTO CHURCH STREET, LEFT INTO MASUKWANA (EAST STREET), RIGHT INTO REET, LEFT INTO PIET- MARITZ STREET, LEFT INTO PINE STREET, TO CHURCH STREET INTO CHURCH STREET, LEFT INTO WEST STREET, RIGHT INTO BERG STREET, RIGHT INTO LD GREYTOWN ROAD AND PROCEED ALONG THE REMAINDER OF THE FORWARD ROUTE IN
12.11	2207BP2207BP0	0050962 - DUNDEE TO PEACEVALE/FORES	STDALE
	RIGHT INTO HA. WITH HAJEE JAI COMMERCIAL S	EE JAMAL STREET, PROCEED ALONG HA MAL STREET INTO FORESTDALE, OFFLOA	EET, PROCEED ALONG SMITH STREET, TURN RIGHT INTO VICTORIA STREET (R68), TURN JEE JAMAL STREET, AND TURN RIGHT INTO PEACEVALE, OFFLOAD AND LOAD. PROCEED D, LOAD. FROM FORESTDALE TURN RIGHT INTO COMMERCIAL STREET, PROCEED ALONG PROCEED ALONG WILSON STREET, TURN RIGHT INTO VICTORIA STREET (R68), PROCEED XI RANK.
12.12	FROM DUNDEE INTO BROWNING RIGHT INTO UNI	G STREET, AND PROCEED ALONG BROWN ON STREET, PROCEED ALONG UNION ST	STDALE EET, PROCEED ALONG SMITH STREET, TURN LEFT INTO VICTORIA STREET (R68), TURN LEFT ING STREET STRAIGHT INTO MPATI ROAD, OFFLOAD, LOAD. FROM MPATI ROAD TURN REET, TURN LEFT INTO KARL LANDMAN STREET TO PICK N PAY CENTRE, OFFLOAD, LOAD. ITO BEACONSFIELD STREET TO SPAR, OFFLOAD, LOAD.
12.13	2207BP2207XJ10	050582 - DUNDEE TO EMPANGENI	
	PROCEED ALON BABANANGO, FO EMPANGENI (R3	G VICTORIA STREET (R68), FOLLOW R68/ DLLOW R68 UP TO R34, TURN RIGHT INTO	EET, PROCEED ALONG SMITH STREET, TURN RIGHT INTO VICTORIA STREET (R68), 733, TURN RIGHT INTO R68, FOLLOW R68 TO NQUTHU, PROCEED ALONG R68 TO R34, FOLLOW R34 TO MELMOTH, FOLLOW R34 TO NKWALENI, TURN LEFT TOWARDS , STRAIGHT INTO MAIN ROAD, TURN RIGHT INTO WEIGHTMAN STREET TAXI RANK, UTE IN REVERSE.
	ALONG VICTORI (R34), INTO R66 FOLLOW R34 TC	A STREET (R68), FOLLOW R68/R33 TO VR , AND PROCEED TO ULUNDI TAXI RANK, C) NKWALENI, TURN LEFT TOWARDS EMPA	EET, PROCEED ALONG SMITH STREET, TURN LEFT INTO VICTORIA STREET (R68), PROCEED HEID, TURN RIGHT INTO VRYHEID BYPASS (R34) PROCEED ALONG R34 TOWARDS ULUNDI IFFLOAD ONLY. FROM ULUNDI TAXI RANK RETURN TO R34, FOLLOW R34 TO MELMOTH, NGENI (R34), PROCEED ALONG R34 TO EMPANGENI STRAIGHT INTO MAIN ROAD, TURN LOAD AND RETURN ALONG THE FORWARD ROUTE IN REVERSE.

	2%			0 4 7 F T F
M		transport		GAZETTE
- Sh		Department: Transport		LGKZNG38-2022-DEC
	AND AND A	Province of KwaZulu-Natal		REGION: ALL
40.44				
12.14	2202DH21004R1	10050923 - DUNDEE TO DURBAN ALTERN	ATIVE ROUTE	
	MAIN ROAD (M3 MAIN ROAD M3 INTO J. S. MARI DUTCH ROAD (I (M4) TURN LEF LOAD AND RET ALTERNATIVE GREYTOWN, PF GREYTOWN, PF GREYTOWN, PF STREET, TURN STAPPLETON N3 OFFRAMP IN	31), TURN RIGHT INTO MOODLE STREET 1, PROCEED WITH OLD MAIN ROAD, TUR WICK HIGHWAY (M13), PROCEED WITH J M13), PROCEED WITH OLD DUTCH ROAD T INTO ALBERT STREET, THEN UMGENI F URN AS PER RETURN ROUTE BELOW AN ROUTE TAXI RANK FOLLOW THE SAME ROUTE ROCEED TO NEW HANOVER, AND PROCE JAD TO ONRAMP TO N3, PROCEED WITH ROCEED WITH OLD MAIN ROAD (M31), TU RIGHT INTO OLD MAID ROAD (M31), PROCE ROAD (M5), TURN LEFT INTO J. S. MARWIN ITO OLD DUTCH ROAD (M13), PROCEED	ID THE REMAINDER OF THE FORWARD ROUTE UP TO POMEROY, PROCEED TO TUGELA FERR' EED TO PIETERMARITZBURG, ENTERING ALONG N3, BYPASS CATO RIDGE, PROCEED ALONG N3 IRN RIGHT INTO MODDLE STREET PINETOWN, C JCEED WITH OLD MAIN ROAD M31, TURN RIGHT CK HIGHWAY (M13), PROCEED WITH J. S. MARW WITH OLD DUTCH ROAD STRAIGHT INTO ALICE	TH MOODLE STREET, TURN RIGHT INTO OLD ED WITH STAPPLETON ROAD (M5), TURN LEFT 3, PROCEED WITH N3 OFFRAMP INTO OLD Y AT YMCA. PROCEED WITH ALICE STREET N LEFT INTO OSBORNE STREET, OFFLOAD AND IN REVERSE. Y, PROCEED TO KEATS DRIFT, PROCEED TO & NEW GREYTOWN ROAD, PROCEED WITH NEW 3- OFF RAMP INTO M13, LEFT INTO OLD MAIN OFFLOAD ONLY. PROCEED WITH MOODLE INTO STAPPLETON ROAD (M5) PROCEED WITH INCK HIGHWAY (M13), INTO N3, PROCEED WITH ISTREET, OFFLOAD ONLY AT YMCA. PROCEED WITH
	OSBORNE STRI ROUTE IN REVE CONDITIONS/RI PERMITTED ON RETURN ROUTI	EET TÒ OSBORNE TAXI RANK, OFFLOAD ERSE. ESTRICTIONS NO PICKING UP OF PASSE I THE RETURN JOURNEY BETWEEN DUN E FROM DURBAN TO DUNDEE FROM OSI 3ET, CANONGATE ROAD, INTO THE WES'	EET, THEN INTO UMGENI ROAD, TURN LEFT IN AND LOAD AND RETURN AS PER RETURN ROU INGERS IS ALLOWED ON THE FORWARD JOURN DEE AND DURBAN. BOURNE STREET TAXI RANK INTO FIRST AVENU TERN FREEWAY (N3) AND PROCEED ALONG N3	TE AND THE REMAINDER OF THE FORWARD IEY, NO SETTING DOWN OF PASSENGERS IS JE JOIN EPSON ROAD, UMGENI ROAD INTO
12.15	2207BP2207BP0	00050946 - DUNDEE TO SIBONGILE TOWN	NSHIP	
	VICTORIA STRE			EED ALONG SMITH STREET, TURN RIGHT INTO ET STRAIGHT INTO SIBONGILE. OFFLOAD, LOAD
12.16	2207BP2207BP0	00050947 - DUNDEE TO RORKE'S DRIFT (VIA BON DOU/DE WAAL).	
	PROCEED ALO	NG VICTORIA STREET (R68), TURN LEFT	REET, PROCEED ALONG SMITH STREET, TURN INTO WILSON STREET (R33), PROCEED ALONG ORKE DRIFT, SHIYANE MISSION, OFF LOAD, LOA	RIGHT INTO VICTORIA STREET (R68), WILSON STREET, FOLLOW R33, TURN LEFT AD AND RETURN ALONG THE FORWARD ROUTE
12.17	2207BP2207BP0	00050950 - DUNDEE TO VRYHEID		
	WITH R68/33 BE RANK, OFFLOA CRESCENT, TU CRESCENT, PR	ECOMING R33, PROCEED WITH R33(P34-3 D ONLY. FROM VRYHEID TAXI RANK TUP RN LEFT INTO RAILWAY STATION TAXI R	IANK, AND OFFLOAD ONLY. FRÓM RAILWAY STA IGHT INTO VRYHEID TAXI RANK, LOAD ONLY AN	STREET, TURN RIGHT INTO VRYHÉID TAXI NG CHURCH STREET STRAIGHT INTO STRETCH ATION TAXI RANK TURN RIGHT INTO STRECH
12.18	2207BP2207BP0	00050958 - DUNDEE TO DUNDEE HOSPIT	AL	
	VICTORIA STRE	: TAXI RANK TURN RIGHT INTO SMITH ST EET (R68), TURN LEFT INTO CORPORATIO RD ROUTE IN REVERSE.	REET, PROCEED ALONG SMITH STREET, PROC DN STREET, PROCEED STRAIGHT INTO DUNDER	EED ALONG SMITH STREET, TURN RIGHT INTO E HOSPITAL, OFFLOAD, LOAD AND RETURN
12.19	2207BP2207BP0	00050960 - DUNDEE TO STRATHMORE PA	ARK	
			REET, PROCEED ALONG SMITH STREET, TURN RETURN ALONG FORWARD ROUTE IN REVERS	
12.20	21004P2100F61	0047346 - DUNDEE TO NEWCASTLE		
	PROCEED ALOI INTO R621 PRO TO NEWCASTLE	NG VICTORIA STREET (R68), TURN RIGH CEED ALONG R621 TO HATTINGSPRUIT, E OFF RAMP, LEFT TO NEWCASTLE (ALL	REET, PROCEED ALONG SMITH STREET, TURN T INTO KARL LANDMAN STREET, PROCEED ALO FOLLOW R621 TO DANNHAUSER, FOLLOW R62 LEN STREET), PROCEED ALONG ALLEN STREET O NEWCASTLE TAXI RANK, OFFLOAD, LOAD AN	NG KARL LANDMAN, FOLLOW RÈ8 TÚRN RIGHT 1 TO N11, TURN RIGHT INTO N11, FOLLOW N11 TURN LEFT INTO TERMINUS STREET,

		transport		GAZETTE
		Department:		LGKZNG38-2022-DEC
4	ALL	Transport Province of KwaZulu-Natal		REGION: ALL
1)	Application Nu	nber: APP0147872	2)	Gazette Number: LGKZNG38-2022-DEC
3)	Applicant: DN 2 ID NO. 8004225 Association: DU		4)	Applicant Address: P.O BOX 534 GLENCOE
5)	Existing Licence ID NO. 7710245	e Holder: MD MPUNGOSE 446080	6)	3000 Existing Licence Holder Address: P O BOX 1264 DANDEE KWAZULU-NATAL 3000
7) 9)	Vehicle Type: N		8) 10)	Operating Licence Number: LGKZN0203000886 1 X 15 (SEATED) + 0 (STANDING)
11)	Region: UMZIN			
12.1		0047597 - DUNDEE TO NQUTU		
	PROCEED ALO	IG VICTORIA STREET (R68), FOLLOW R68/R33	, TURN RIGHT INTO R6	ITH STREET, TURN RIGHT INTO VICTORIA STREET (R68), 8 FOLLOW R68 TO NQUTHU, TURN RIGHT AT NQUTHU (R68/P54), VK, OFFLOAD, LOAD AND ALONG THE FORWARD ROUTE IN
	CONDITIONS / RESTRICTIONS THE PICKING UP AND SETTING DOWN OF PASSENGERS ON THIS ROUTE MUST BE CONDUCTED STRICTLY AND IN ACCORDANCE WITH AGREEMENT BETWEEN DUNDEE TAXI ASSOCIATION AND NQUTHU TAXI ASSOCIATION DATED 2006. 01. 03. THE ROUTE MAY ONLY BE ALLOCATED TO THOSE MEMBERS AND VEHICLE FOR WHICH SPECIFICALLY APPLICATION HAVE BEEN MADE AND APPROVED BY THE BOARD.			
12.2	21004P2207CF0	0047599 - DUNDEE TO ANNIEVILLE		
	ALTERANTIVE 1 FROM DUNDEE TAXI RANK TURN RIGHT INTO SMITH STREET, PROCEED ALONG SMITH STREET, TURN RIGHT INTO VICTORIA STREET (R68), PROCEED ALONG VICTORIA STREET (R68), TURN RIGHT INTO KARL LANDMAN STREET, PROCEED ALONG KARL LANDMAN STREET, FOLLOW R68 TURN RIGHT INTO R621 PROCEED ALONG R621 TO HATTINGSPRUIT, FOLLOW R621 TO DANNHAUSER, FOLLOW R621, TURN RIGHT INTO P38, PROCEED ALONG P38 TO ANNIEVILLE, KWAMDAKANE TAXI RANK, OFFLOAD, LOAD AND RETURN ALONG THE FORWARD ROUTE IN REVERSE.			
	CONDITIONS: NO PICK UP ALLOWED AT ANNIVILLE AS PER THE INSTRUCTION OF DUNDEE TAXI ASSOCIATION.			
	PROCEED ALOI STREET, PROC	TAXI RANK TURN RIGHT INTO SMITH STREET NG VICTORIA STREET (R68), TURN LEFT INTO	BROWNING STREET, F ARGYLL STREET, PRO	ITH STREET, TURN RIGHT INTO VICTORIA STREET (R68), ROCEED ALONG BROWNING STREET, TURN RIGHT INTO UNION ICEED ALONG ARGYLL STREET TO P272 FOLLOW P272 TO WARD ROUTE IN REVERSE.
12.3	21004P21003Q1	0047348 - DUNDEE TO POMEROY (VIA HELPM	EKAAR)	
	PROCEED ALO R33 TO POMER	IG VICTORIA STREET, LEFT INTO WILSON STR	REET (R33), PROCEED	ITH STREET, TURN RIGHT INTO VICTORIA STREET (R68), ALONG WILSON STREET, FOLLOW R33 TO HELPMEKAAR, FOLLOW E STREET, TURN LEFT INTO POMEROY TAXI RANK AND RETURN
12.4	21004P2100F51	0047349 - DUNDEE TO DANNHAUSER		
	PROCEED ALO R621, PROCEE	NG VICTORIA STREET (R68), TURN INTO KARL) ALONG R621 TO HATTINGSPRUIT, FOLLOW F	LANDMAN, PROCEED R621 TO DANNHAUSER	ITH STREET, TURN RIGHT INTO VICTORIA STREET (R68), ALONG KARL LANDMAN STREET, FOLLOW R68 TURN RIGHT INTO , ACROSS THE BRIDGE INTO DANNHAUSER, TURN LEFT INTO MAIN AN ALONG THE FORWARD ROUTE IN REVERSE.
12.5		0047594 - DUNDEE TO LADYSMITH		
	PROCEED ALOI R614, PROCEED N11 STRAIGHT RIGHT INTO ILL CROWSHAW R0	NG VICTORIA STREET (R68), TURN RIGHT INT() ALONG R614, TURN LEFT INTO R602, PROCE TO NEWCASTLE ROAD, PROCEED ALONG NE' ING STREET TAXI RANK, OFFLOAD ONLY. PRO	Ó KARL LANDMAN STR EED ALONG R602, TURI WCASTLE ROAD, TURN DCEED ALONG ILLING S TRAIGHT INTO LYELL F	ITH STREET, TURN RIGHT INTO VICTORIA STREET (R68), EET, PROCEED ALONG KARL LANDMAN STREET, TURN LEFT INTO V LEFT INTO N11, FOLLOW N11 TO LADYSMITH, PROCEED ALONG I LEFT INTO WILLIS STREET, PROCEED WILLIS STREET, TURN STREET, TURN RIGHT INTO ALFRED STREET, TURN LEFT INTO OAD, PROCEED ALONG LYELL ROAD, AND TURN LEFT INTO TE IN REVERSE.
12.6	21004P2100BF1	0047596 - DUNDEE TO NKANDLA		
	PROCEED ALOI INTO P50/3, PRO	NG VICTORIA STREET (R68), FOLLOW R68/R33 DCEED ALONG P50/3 TO NKANDLA TAXI RANK	, TURN RIGHT INTO R6	ITH STREET, TURN RIGHT INTO VICTORIA STREET (R68), 8 FOLLOW R68 TO NQUTHU, TURN RIGHT AT NQUTHU (R68), RIGHT 9 RETURN ALONG THE FORWARD ROUTE IN REVERSE.
12.7	21004P21004Q0	0047605 - DUNDEE TO JOHANNESBURG:		
	JOHANNESBUR STREET, PROC STREET, TURN INTO WANDERE FORWARD ROU ALTERNATIVE F	G, TURN RIGHT INTO M2, PROCEED WITH M2 EED WITH END STREET OFFRAMP INTO ANDE LEFT INTO COMMISSIONER STREET (R24), TU RS STREET, TURN LEFT INTO NOORD STREE TE IN REVERSE. IOUTE 2: FROM DUNDEE TAXI RANK PROCEEI	COFFRAMP INTO SIEME IRSON STREET, PROCI JRN RIGHT INTO RISSIN IT (JOHANNESBURG R/ D AS PER ROUTE ABO ¹	E ABOVE UP TO N3 AT HEIDELBERG, FOLLOW N3 TO IRT ROAD (M31), PROCEED WITH SIEMERT ROAD, INTO END EED WITH ANDERSON STREET, TURN RIGHT INTO NUGGET STREET (M9), TURN RIGHT INTO DE VILLIERS STREET, TURN LEFT NILWAY TAXI RANK), OFFLOAD, LOAD AND RETURN ALONG THE YE UP TO N3 AT HEIDELBERG. AT HEIDELBERG TURN RIGHT INTO D M2, PROCEED WITH M2 OFFRAMP INTO SIEMERT ROAD (M31),
	PROCEED WITH COMMISSIONER	I SIEMERT ROAD, INTO END STREET, INTO AN R STREET (R24), TURN RIGHT INTO RISSIK STI	IDERSON STREET, TUP REET (M9), TURN RIGH	IN RIGHT INTO NUGGET STREET, TURN RIGHT INTO T INTO DE VILLIERS STREET, TURN LEFT WANDERERS STREET, , OFFLOAD, LOAD AND RETURN ALONG FORWARD ROUTE

		transport		GAZETTE
02		Department:		LGKZNG38-2022-DEC
		Transport		REGION: ALL
	ASTRUKUME SAME	Province of KwaZulu-Natal		REGION. ALL
12.8	FROM DUNDEE PROCEED ALON PROCEED ALON PROCEED ALON PROCEED TO C PIETERMARITZE RIGHT INTO JAE	NG VICTORIA STREET (R68), TURN RIGH NG R614, TURN LEFT INTO R602, FOLLO NG R602, TURN LEFT INTO N11, FOLLOV OLENSO, BYPASSING COLENSO, TURN BURG, TURN RIGHT AT BHAMBATHA (GI	TREET, PROCEED ALONG SMITH STREET, TURN TT INTO KARL LANDMAN STREET, PROCEED ALO WW R602 TO WASBANK, FOLLOW R602 TO WESSI VN11 TO LADYSMITH, TURN LEFT INTO P32, TUF I LEFT INTO R103, PROCEED TO FRERE, TURN L REYTOWN ROAD) INTO CHURCH STREET, TURN HT INTO BOSHOFF STREET, TURN LEFT INTO PI	DNG KARL LANDMAN, TURN LEFT INTO R614, ESNEK, FOLLOW R602 TO ELANDSLAAGTE, RN RIGHT INTO P325, PROCEED TO P544, EFT INTO N3, PROCEED WITH N3 TO I LEFT INTO MASUKWANA (EAST STREET), TURN
	NEW GREYTOW JABU NDLOVU (TERMINAL NO1	LOOP) STREET, RIGHT INTO BOSHOFF (CHURCH / PINE) (KPC0031), AND RETU	YTOWN ROAD) INTO CHURCH STREET, LEFT INT STREET, LEFT INTO PIET- MARITZ STREET, LEF JRN INTO CHURCH STREET, LEFT INTO WEST ST G OLD GREYTOWN ROAD AND PROCEED ALONG	T INTO PINE STREET, TO CHURCH STREET
12.9	2207BP2207BP0	0050962 - DUNDEE TO PEACEVALE/FOR	RESTDALE	
	RIGHT INTO HA. WITH HAJEE JAI COMMERCIAL S	JEE JAMAL STREET, PROCEED ALONG MAL STREET INTO FORESTDALE, OFFL	TREET, PROCEED ALONG SMITH STREET, TURN HAJEE JAMAL STREET, AND TURN RIGHT INTO I OAD, LOAD. FROM FORESTDALE TURN RIGHT IN TT, PROCEED ALONG WILSON STREET, TURN RI TAXI RANK.	PEACEVALE, OFFLOAD AND LOAD. PROCEED
12.10	FROM DUNDEE INTO BROWNIN RIGHT INTO UN	G STREET, AND PROCEED ALONG BRO ION STREET, PROCEED ALONG UNION	DRESTDALE TREET, PROCEED ALONG SMITH STREET, TURN WNING STREET STRAIGHT INTO MPATI ROAD, (STREET, TURN LEFT INTO KARL LANDMAN STRI T INTO BEACONSFIELD STREET TO SPAR, OFFL	EET TO PICK N PAY CENTRE, OFFLOAD, LOAD.
12.11	2207BP2207XJ1	0050582 - DUNDEE TO EMPANGENI		
	PROCEED ALON BABANANGO, FO EMPANGENI (R3	NG VICTORIA STREET (R68), FOLLOW R OLLOW R68 UP TO R34, TURN RIGHT IN	TREET, PROCEED ALONG SMITH STREET, TURN 68/R33, TURN RIGHT INTO R68, FOLLOW R68 TO ITO R34, FOLLOW R34 TO MELMOTH, FOLLOW R ENI, STRAIGHT INTO MAIN ROAD, TURN RIGHT I ROUTE IN REVERSE.	NQUTHU, PROCEED ALONG R68 TO 34 TO NKWALENI, TURN LEFT TOWARDS
	ALONG VICTOR (R34), INTO R66 FOLLOW R34 TO	IA STREET (R68), FOLLOW R68/R33 TO , AND PROCEED TO ULUNDI TAXI RAN D NKWALENI, TURN LEFT TOWARDS EM	TREET, PROCEED ALONG SMITH STREET, TURN VRYHEID, TURN RIGHT INTO VRYHEID BYPASS K, OFFLOAD ONLY. FROM ULUNDI TAXI RANK RE MPANGENI (R34), PROCEED ALONG R34 TO EMP, ND, LOAD AND RETURN ALONG THE FORWARD F	(R34) PROCEED ALONG R34 TOWARDS ULUNDI ETURN TO R34, FOLLOW R34 TO MELMOTH, ANGENI STRAIGHT INTO MAIN ROAD, TURN
12.12	2207BP2207BP0	0050946 - DUNDEE TO SIBONGILE TOW	/NSHIP	
	VICTORIA STRE	ET (R68), TURN LEFT INTO CONRHILL S LONG THE FORWARD ROUTE IN REVER	STREET, AND PROCEED ALONG CORNHILL STRE	CEED ALONG SMITH STREET, TURN RIGHT INTO EET STRAIGHT INTO SIBONGILE. OFFLOAD, LOAD
12.13		0050948 - DUNDEE TO WASBANK		
	ALONG VICTOR WASBANK TAXI	IA STREET (R68), FOLLOW P33-2, PROC RANK, OFFLOAD, LOAD, RETURN ALON	T, PROCEED ALONG SMITH STREET, TURN RIGH SEED ALONG P33-2 TO WASBANK, PROCEED ALC NG THE FORWARD ROUTE IN REVERSE.	
12.14		0050950 - DUNDEE TO VRYHEID		
	WITH R68/33 BE RANK, OFFLOAD CRESCENT, TUP CRESCENT, PRO	COMING R33, PROCEED WITH R33(P34 D ONLY. FROM VRYHEID TAXI RANK TU RN LEFT INTO RAILWAY STATION TAXI	RANK, AND OFFLOAD ONLY. FROM RAILWAY ST. RIGHT INTO VRYHEID TAXI RANK, LOAD ONLY AN	H STREET, TURN RIGHT INTO VRYHEID TAXI NG CHURCH STREET STRAIGHT INTO STRETCH
12.15	2207BP2207BP0	0050958 - DUNDEE TO DUNDEE HOSPI	TAL	
	VICTORIA STRE		TREET, PROCEED ALONG SMITH STREET, PROC ION STREET, PROCEED STRAIGHT INTO DUNDE	CEED ALONG SMITH STREET, TURN RIGHT INTO E HOSPITAL, OFFLOAD, LOAD AND RETURN
12.16	2207BP2207BP0	0050960 - DUNDEE TO STRATHMORE P	YARK	
			TREET, PROCEED ALONG SMITH STREET, TURN D RETURN ALONG FORWARD ROUTE IN REVERS	
12.17		0047346 - DUNDEE TO NEWCASTLE		
	PROCEED ALON INTO R621 PRO TO NEWCASTLE	NG VICTORIA STREET (R68), TURN RIGH CEED ALONG R621 TO HATTINGSPRUIT E OFF RAMP, LEFT TO NEWCASTLE (AL	TREET, PROCEED ALONG SMITH STREET, TURN IT INTO KARL LANDMAN STREET, PROCEED ALO F, FOLLOW R621 TO DANNHAUSER, FOLLOW R62 LEN STREET), PROCEED ALONG ALLEN STREET TO NEWCASTLE TAXI RANK, OFFLOAD, LOAD AN	DNG KARL LANDMAN, FOLLOW RÈ8 TÜRN RIGHT 21 TO N11, TURN RIGHT INTO N11, FOLLOW N11 1 TURN LEFT INTO TERMINUS STREET,
12.18	KZPRERC27258	33 - DUNDEE TO STRATHFORD FARM		
		TAXI RANK TURN RIGHT INTO SMITH S ARM AND RETURN WITH PASSENGERS	TREET, FROM SMITH STREET TURN LEFT INTO (S USING THE SAME ROUTE.	COMMERCIAL STREET FOLLOW R33 TO

		transport Department: Transport Province of KwaZulu-Natal		GAZETTE LGKZNG38-2022-DEC REGION: ALL
1)	Application Nun	nber: APP0147869	2)	Gazette Number: LGKZNG38-2022-DEC
3)	Applicant: BP S ID NO. 60092055 Association: NC	551083	4)	Applicant Address: P.O BOX 2072 EZAKHENI 3381
5)	Existing Licence ID NO. NOT APF	e Holder: NOT APPLICABLE PLICABLE	6)	Existing Licence Holder Address: NOT APPLICABLE
7)	Type of applicat	ion: NEW OPERATING LICENCE	8)	Operating Licence Number: NOTAVAILABLE
9)	Vehicle Type: M		10)	1 X 15 (SEATED) + 0 (STANDING)
11)	Region: UTHUK	ELA		
12.1	 AZPRERC2895471 - SCHOLARS AND THEIR PERSONAL EFFECTS: A814 NTULO STREET TO MANCANAKAZAN PRIMARY SCHOOL AT 05:30 FROM NTULO STREET A814 GO STRAIGHT AND TURN LEFT FIND A ROAD CALLED IMBOKI STREET GO STRAIGHT AND TURN LEFT WHERE I TAKE TWO CHILDREN AT A652 IMVUBU STREET, GO STRAIGHT TURN RIGHT AND TAKE ONE CHILD AT A641 IMVUBE STREET, GO STRAIGHT TURN RIGHT AND TAKE ONE CHILD AT A652 IMVUBU STREET, GO STRAIGHT TURN RIGHT AND TURN RIGHT GO STRAIGHT CROSS THE GARAGE TURN LEFT TO INTONDOLO STREET AND TURN LEFT TO IMVUBU STREET, GO STRAIGHT AND TAKE ONE CHILD AT A641 IMVUBE STREET, GO STRAIGHT TURN RIGHT AND TAKE ONE CHILD AT A591 UMKHOMBE STREET, GO STRAIGHT AND TURN RIGHT GO STRAIGHT CROSS THE GARAGE TURN LEFT TO INTONDOLO STREET AND TURN LEFT TO IMVUBU STREET AT THE ROBOTS AND GO STRAIGHT TO ST CHADS GO OVER THE BRIDGE AND TURN LEFT AND FIND MAGUBANE STREET INS CHADS ON THE FIRST STOP TAKE A CHILD ONE CHILD AT MAGWAZA 137 STOP, GO STRAIGHT AND TURN LEFT TAKE SHAKA STREET FOUR CHILDREN THAT I TAKE, GO STRAIGHT TO ST CHADS THAT IS IN THE RURAL AREAS AND TAKE ONE CHILD AT NKOSI STORE, THEN GO STRAIGHT TO TURN LEFT TO HAT IS THE HELLMEKAN ROAD GO STRAIGHT TO THE BRIDGE AND TURN LEFT TO THE ST CHADS MISSION AND TAKE TWO CHILDREN AND TURN LEFT TO HEKKMEKAN ROAD AND GO STRAIGHT TO THE BRIDGE AND TURN LEFT TO THE ST CHADS MISSION AND TAKE TWO CHILDREN AND TURN LEFT TO HEKKMEKAN I TURN RIGHT AND TURN TO LEFT TO 2000 AND TAKE ONE CHILD TO NHLALAKAHLE IN MA 2000 THEN TURN TO THE ROAD HELLMEKAN ROAD AND GO STRAIGHT DO THE BRIDGE AND TURN LEFT TO THE ROAD HELLMEKAN NOAD AND TURN TO LEFT TO ZO00 AND TAKE ONE CHILD TO NHLALAKAHLE IN MA 2000 THEN TO THE ROAD HELLMEKAN SCHOOL AT 7:30. JUST BECAUSE OF COVID-19 THE CHILDREN ARE NOT ALLOWED TO GO TO SCHOOL WHEN THEY ARE MANY. GO BACK HOME WAITING FOR THE TIME AT AFTERNOON RETURN THE SAME ROUTE IN REVERSE. 			

	transport Department: Transport Province of KwaZulu-Natal		GAZETTE LGKZNG38-2022-DEC REGION: ALL
1)	Application Number: APP0147880	2)	Gazette Number: LGKZNG38-2022-DEC
3)	Applicant: LS ZUMA ID NO. 6812185434083 Association: UMLAZI A B C AND W TAXI OWNERS ASSOC	4) CIATION	Applicant Address: B 1173 UMLAZI TOWNSHIP UMLAZI DURBAN KWA-ZULU NATAL 4031
5)	Existing Licence Holder: NOT APPLICABLE ID NO. NOT APPLICABLE	6)	Existing Licence Holder Address: NOT APPLICABLE
7)	Type of application: NEW OPERATING LICENCE	8)	Operating Licence Number: LGKZN1203000676
9)	Vehicle Type: MINIBUS	10)	1 X 15 (SEATED) + 0 (STANDING)
11)	Region: NINGIZMU 2		
12.1	INTO POINT ROAD, RIGHT INTO BAY TERRACE, RIGHT INTO SH THE RANK IN RUSSELL STREET FROM EMAWELWENI TAXI RANK ALONG ANY OF THE ROUTES AND RETURN, TURNING RIGHT INTO MANGOSUTHU HIGHWAY EZIMBUZINI TAXI RANK AND RETURN TO EMAWELWENI TAXI R DURBAN TO UMLAZI (A,B,C & W) "FROM THE TAXI RANK ON RI ROAD, INTO CHIEF ALBERT LUTHULI FREEWAY (M4), INTO MAN SOLOMON MAHLANGU ROAD, AND PROCEED ALONG ANY OF FROM EZIMBUZINI TAXI RANK, RIGHT INTO PRINCE MCWAYIZE RIGHT INTO SOLOMON MAHLANGU ROAD, LEFT INTO VENIYEM	LEFT INTO CHIEF ALI IEPSTONE ROAD, LEI INTO AND ALONG M/ LEFT INTO SIBUSIS(ANK ALONG THE SAN JSSELL STREET, ALC IGOSUTHU HIGHWAY ROUTES IN REVERSE INI ROAD, INTO SIBUS II ROAD AND PROCEI	BERT LUTHULI FREEWAY (M4), RIGHT INTO WEST STREET, RIGHT FT INTO PINE STREET, INTO RUSSELL STREET, AND PROCEED TO ANGOSUTHU HIGHWAY, LEFT INTO PRINCE MSHIYENI HOSPITAL D MDAKANE ROAD, INTO PRINCE MCWAYIZENI ROAD, PROCEED TO WE ROUTE IN REVERSE."4. RETURN JOURNEY: DNG RUSSELL STREET, LEFT INTO LEOPOLD STREET, INTO MARKET Y (M30) OFF RAMP, INTO MANGOSUTHU HIGHWAY, RIGHT INTO E TO THE STARTING POINT. SISO MADAKANE ROAD, LEFT INTO MANGOSUTHU HIGHWAY,
12.2	2202IR238ZQM00049307 - UMLAZI TO MANGOSUTHU HIGHWAY FROM EMAWELENI TAXI RANK (ON ROAD 2003), ALONG ROAD NO.304, RIGHT INTO VENIYENI, RIGHT INTO SOLOMON MAHLAI	2003, RIGHT INTO BL	ESSING MABASO ROAD, RIGHT INTO ROAD 336, RIGHT INTO ROAD IGOSUTHU HIGHWAY.
12.3	2202IR238Z2U00049308 - EMAWELENI TO MANGOSUTHU HIGHV FROM EMAWELWENI TAXI RANK (ON ROAD 2003) ALONG ROAD SOLOMON MAHLANGU, LEFT INTO MANGOSUTHU HIGHWAY.		NIYENI ROAD, RIGHT INTO ROAD NO.403 AND RETURN, RIGHT INTO
12.4	21004R2202IR00049310 - DURBAN TO UMLAZI (A,B,C & W) FROM THE TAXI RANK ON RUSSELL STREET, ALONG RUSSELL LUTHULI FREEWAY (M4), INTO MANGOSUTHU HIGHWAY (M30) AND PROCEED ALONG ANY OF ROUTES (1) OR (2) IN REVERSE EZINMBUZINI TO UMLAZI (A, B, C & W) FROM EZIMBUZINI TAXI RANK, RIGHT INTO PRINCE MCWAYIZE RIGHT INTO SOLOMON MAHLANGU ROAD, LEFT INTO VENIYEM	OFF RAMP, INTO MAI TO THE STARTING I NI ROAD, INTO SIBUS	NGOSUTHU HIGHWAY, RIGHT INTO SOLOMON MAHLANGU ROAD, POINT. SISO MADAKANE ROAD, LEFT INTO MANGOSUTHU HIGHWAY,

K		transnart		
25		transport Department:		GAZETTE
2		Transport		LGKZNG38-2022-DEC
~		Province of KwaZulu-Natal		REGION: ALL
1)	Application Nur	nber: APP0147885	2)	Gazette Number: LGKZNG38-2022-DEC
3)	Applicant: LB M ID NO. 55030652 Association: UN		4)	Applicant Address: P O BOX 1069 KOKSTAD
5)	Existing Licence ID NO. NOT APP	e Holder: NOT APPLICABLE PLICABLE	6)	4700 Existing Licence Holder Address: NOT APPLICABLE
7)	Type of applicat	tion: NEW OPERATING LICENCE	8)	Operating Licence Number: LGKZN0503000387
9)	Vehicle Type: M	IINIBUS TAXI	, 10)	1 X 9-16 (SEATED) + 0 (STANDING)
11)	Region: HARRY	GWALA		
12.1	FROM UMZIMKL TURN RIGHT JO		CEED AND) AND PASS IBISI TOWNSHIP, RIETVLEI LOCATION PROCEED AND TURN LEFT JOIN R56 PASS CEDAVILLE PROCEED AND TURN RIGHT TE.
12.2	2 3100LL21009Z10047056 - FROM UMZIMKULU TAXI RANK TURN RIGHT JOIN R576 PROCEED PASS CLYDSDALE J.S.S. PROCEED AND PASS IBISI/ SHIP PROCEED AND PASS RIETVLEI LOCATION PROCEED AND PASS NGQUMARHENI JUCTION PROCEED AND TURN RIGHT JOIN R56, PASS WIMPY PROCEED AND JOIN HOPE STREET TURN RIGHT JOIN DOWER STREET TO KOKSTAD TAXI RANK AND RETURN ON THE SAME ROUTE.			
12.3	3 3100LL2206LS10047062 - UMZIMKHULU TO DURBAN UMZIMKHULU TAXI RANK TURN LEFT JOIN R56 PROCEED PASS IXOPO PASS RICHMOND PROCEED AND TURN RIGHT JOIN UMLAAS ROAD AND JOIN N3 PASS CAMPERDOWN PASS MARIAN HILL TOLL PLAZA PROCEED AND TURN LEFT TO M1 RICHMOND ROAD OFF RAMP TURN LEFT TO RICHMOND ROAD PROCEED JOIN M31 OLD MAIN ROAD (DROP OFF) AND PROCEED AND TURN RIGHT TO CROMPTON ROAD TURN LEFT TO M13 PROCEED AND TURN RIGHT TO BEREA ROAD JOIN WEST STREET AND TURN LEFT TO BROOK ROAD AND TURN TO DURBAN THEATRE LANE TAXI RANK.			
	JOIN N3 TAKE N	113 OFF RAMP PROCEED ON M13 TURN LEFT TO M31 OLD DIN N3 PROCEED TURN RIGHT TO BEREA ROAD JOIN WES	MAIN ROA	R56 PASS IXOPO, PASS RICHMOND TURN RIGHT TO UMLAAS ROAD ID (DROP OFF PROCEED AND TURN RIGHT TO CROMPTON TURN AND TURN LEFT TO BROOK ROAD AND TURN RIGHT TO DURBAN
		SS CAMPER DOWN TURN LEFT TO UMLAAS ROAD TURN		TO RUSSELL STREET TURN LEFT TO PINE STREET JOIN N3 PASS 56 PASS RICHMOND PASS IXOPO PROCEED TURN RIGHT TO
12.4	3100LL3100LI10	047063 - UMZIMKULU - UMTATA		
	RIETVLEI LOCA THERE ARE DRO	TION AND HOSPITAL PROCEED AND TURN LEFT JOIN N2 I	PASS MT. A D PASS NO	N PROCEED AND PASS IBISI LOCATION PROCEED AND PASS VYLIFF PASS MT. FRERE. THERE ARE DROP OFFS, PASS QUMBU. RTH CREST CROSS UMTATA BRIDGE PROCEED AND TURN RIGHT. JTE.
12.5	HOPEWELL BRA TAXI RANK AND			CEED AND PASS CARISBROOK STATION PROCEED AND PASS AND SCHOOL PROCEED AND PASS KFC AND TURN RIGHT TO IXOPO
12.6	CLYDESDALE P RIGHT TO RIET TURN LEFT AT N	ROCEED AND PASS IBISI TOWNSHIP PROCEED AND PAS /LEI TAXI RANK AND HOSPITAL THERE ARE DROP-OFF AI	S RIETVLE ND PICK-UF AND TURN	IMKULU TAXI RANK TURN RIGHT JOIN R56 PROCEED AND PASS I SECONDARY SENIOR SECONDARY SCHOOL PROCEED AND TURN 2'S RETURN BACK AND TURN RIGHT JOIN R56 PROCEED ABND RIGHT JOIN MARCHISON STREET AND CROSS MASGRAVE ND RETURN ON THE SAME ROUTE.
12.7	3100LL3100LL00	047956 - UMZIMKULU - RIETVLEI		
	FROM UMZIMKHULU TAXI RANK TURN RIGHT JOIN R56 PROCEED AND PASS CLYDESDALE PASS MABHOLIDI BRANCH AND THERE ARE DROP-OFFS & PICK-UPS PASS STRAL HOEK BRANCH (DROP-OFF & PICK-UPS) PROCEED TO ELUTHUMENI THERE ARE (DROP-OFFS & PICK-UPS) PROCESS TO KWAZULU AND SLOVAS (DROP-OFFS & PICK-UPS) PROCESS TO DUZE & S.DAMOYI THERE ARE (DROP-OFFS & PICK-UPS) PROCEED AND CROSS MATUGULU BRIDGE, TO MLOZANA (DROP-OFFS & PICK-UPS) PROCEED AND CROSS IBISI LOCATION TO ESIMPINTSHWENI & ESIHLAHLENI (DROP-OFFS & PICK-UPS) PROCEED & CROSS ELUCINGWENI BRIDGE TO KOKSHILL STOP (DROP-OFF & PICK-UPS) PROCEED TO KWANKOSI STOP (DROP-OFF & PICK-UPS) PROCEED TO KWANKOSI STOP (DROP-OFF & PICK-UPS) PROCEED TO KWANKOSI STOP (DROP-OFFS & PICK-UPS) PROCEED AND CROSS DAVE YARD TO PHOLAPAKI & MAHOBE BRANCH (DROP-OFFS & PICK-UPS) PROCESS AND PASS KWANOBILA SCHOOL & RIETVLEI J.S.S. PROCEED AND CROSS DONKERHOEK BRIDGE & PASS BRIDGE PASS ERHAWUKA BRANCH TURN RIGHT TAXI RANK AND RETURN ON THE SAME ROUTE.			
12.8	3100LL22068T10	047952 - UMZIMKULU - PIETERMARITZBURG		
	JOIN ALEXANDE		OCEED TU	PASS RICHMOND PROCEED AND PASS THORNVILLE PROCEED AND IRN RIGHT JOIN LANGALIBALELE STREET PROCEED TURN LEFT TURN ON THE SAME ROUTE.

	transport Department: Transport Province of KwaZulu-Natal		GAZETTE LGKZNG38-2022-DEC REGION: ALL
1)	Application Number: APP0147890	2)	Gazette Number: LGKZNG38-2022-DEC
3)	Applicant: BV MBELE ID NO. 5906265700081 Association: MHLUMAYO TAXI ASSOCIATION	4)	Applicant Address: P.O BOX 99 LADYSMITH 3370
5)	Existing Licence Holder: NOT APPLICABLE ID NO. NOT APPLICABLE	6)	Existing Licence Holder Address: NOT APPLICABLE
7)	Type of application: NEW OPERATING LICENCE	8)	Operating Licence Number: NOTAVAILABLE
9)	Vehicle Type: MINIBUS	10)	1 X 15 (SEATED) + 0 (STANDING)
11)	Region: UTHUKELA		
12.1	2202DH2202DH00054592 - MHLUMAYO TAXI RANK TO KWA THUSHANE M FROM MHLUMAYO TAXI RANK TO KWA THUSHANE, KWANOGEJANE, MAT HLONYANA, STRAIGHT TO WEENEN TAXI RANK (ONLY DROPPING OF PAS SCHOOL, LADYSMITH ROAD, TURN LEFT EZINKANTOLO, KWA SHEZI RESI NHLALAKAHLE MISSION, BACK TO LADYSMITH ROAD, TURN NIGHT MAH ROAD, TURN LEFT TO HELPMEKAAR ROAD, TURN LEFT TO N11 TO SHEPS STREET, INTO GROUP, BACK TO HYDE STREET AND FAIRDOUGH STREET CONVENT STREET (DROP OFF), TURN NIGHT TO MURCHISON STREET, TU QUEEN STREET, TO POORT ROAD, TURN LEFT BATTERY STREET TO HO ROUTE.	SENGERS DENTS, FF ILABATHIN STONE RO T, TURN LE JRN LEFT	ALLOWED) KWAMANKANDANE, TO NTOKOZWENI PRIMARY ROM EZINKANTOLO BACK TO LADYSMITH ROAD, TURN RIGHT I RESIDENTS NEAR HADEBE RESIDENTS, BACK TO LADYSMITH AD, TURN LEFT TO FAIRDOUGH STREET TURN RIGHT TO HYDE EFT TO EGERTON DRIVE, TURN RIGHT TO DIAMANA STREET, TO ALEXANDRA STREET, TURN RIGHT TO LYLLE STREET, TO

		transport Department:		
4		Transport Province of KwaZulu-Natal		REGION: ALL
1)	Application Nur	nber: APP0147896	2)	Gazette Number: LGKZNG38-2022-DEC
3)	Applicant: GM N ID NO. 52060903 Association: M/		4)	Applicant Address: P.O BOX 7707 MADADENI 2951
5)	Existing Licenc ID NO. NOT APP	e Holder: NOT APPLICABLE PLICABLE	6)	Existing Licence Holder Address: NOT APPLICABLE
7)	Type of application	tion: NEW OPERATING LICENCE	8)	Operating Licence Number: LGKZN0103000881
9)	Vehicle Type: N	IINIBUS	10)	1 X 15 (SEATED) + 0 (STANDING)
11)	Region: AMAJU	BA		
12.1	FROM N SECTIO CLINIC OR RIGH MUZIKAYISE JU BREWERY VIA VIA CENTRE. AT RO INGAGANE ROE ROAD. VIA LIGH LEFT AT KIRKLA RANK. RETURN	IT. TURN RIGHT ENTER M SECTION. TURN RIGHT AT R NIOR PRIMARY, TURN RIGHT ENTER L SECTION STRAI(IRGINIA SUPERMARKET, VIA MADADENI LIGHT INDUST BOT TURN RIGHT ENTER MAIN ROAD P483 FROM NEW OT CROSS-OVER INGAGANE RIVER TURN LEFT AT KEY T AND TEXTILE INDUSTRIES EMABHODINI TO NEWCAS NND STREET, TURN RIGHT AT VOORTREKKER STREET WITH SAME ROUTE TO MADADAENI TOWNSHIP.	DAD INTERSE GHT TURN LE RIES, VIA BIN CASTLE TO C WAY MOTOF TLE VIA PRO PROCEED AC	ROAD FROM P1 STOP, VIA POST BOX, TURN LEFT AT STAFFORD ECTION VIA DEDANGIFUNDE HIGH SCHOOL, TURN LEFT FT ON ROAD BETWEEN SECTION 7 AND SECTION 6 TO MADADENI VDA HARDWARE MOYOMUHLE TAXI RANK AND COMMUNITY SIZWENI, BUFFALO FLATS AND UTRECHT TO NEWCASTLE AT RS ROBOT INTO ASIPHEPHE ROAD ENTER ALBERT WESSELS TECTION SERVICE TURN RIGHT ALLEN STREET PROCEED TURN ROSS TERMINUS STREET, ENTER APPROVED NEWCASTLE TAXI
12.2	FROM TAXI RAI STREET, PROCI TURN RIGHT IN STRAIGHT VIA A	EED STRAIGHT TURN RIGHT AT DRAKENSBURG DRIVE TO AMETHYST ROAD PROCEED STRAIGHT TURN RIGH	KER STREET PROCEED ST T AT DRAKEN	TURN LEFT INTO KIRKLAND STREET, TURN LEFT INTO ALLEN TRAIGHT, VIA MONTE VISTA, TURN LEFT INTO AQUAMARINE DRIVE, ISBURG DRIVE, TURN LEFT INTO VICTORIA ROAD PROCEED ROBOT INTO ALLEN STREET PICK AND DROP TO AND FROM.
12.3	FROM NEWCAS	0057662 - NEWCASTLE TO NORMANDEEN TLE TAXI RANK EXIT WITH TERMINUS STREET TURN LE ITH ROAD P39 TO NORMANDIEN PICK AND DROP RETU		THERLAND STREET TURN RIGHT WITH SCOTT STREET TO
12.4	2202BR202BR202BR2022BR202BR2022 MADADENI TO OSIZWENI 2202BR202BR202BR202BR2022 MADADENI TO OSIZWENI FROM MADADENI TO OSIZWENI TOWNSHIP FROM MAGISTRATE OFFICE, MADADENI TOWNSHIP, TURN LEFT ENTER ROAD BETWEEN SECTION 2 AND MUNICIPALITY OFFICES. TURN RIGHT AT BP GARAGE PROCEED STRAIGHT VIA IMBONGOLWENI CHURCH, VIA KHUZANI SHOPPING CENTRE VIA METHODIST CHURCH. SECTIONS 1 PROCEED STRAIGHT AT FOUR WAY STOP ON ROAD BETWEEN RIVERSIDE HOUSES AND SECTION 3 TURN RIGHT AT KWAMABOYA. VIA EHASHINI STOP. VIA ST HOHN CHURCH, TURN RIGHT AT CHECKERS SHOPPING CENTER VIA CLINIC SECTION 3, TURN LEFT AT CLINIC, AND PROCEED VIA MADADENI LIBRARY, VIA BEER WHOLESALE DEPORT, VIA MAZIBUVE TESTING STATION. PROCEED STRAIGHT, AT ZENZELE SHOPPING CENTER, TURN RIGHT AND TURN LEFT VIA MADADENI HOSPITAL ROAD BETWEEN SECTION 6 AND MADADENI HOSPITAL, TURN LEFT AT AMAZULU HIGH SCHOOL, TURN RIGHT AT ROAD INTERSECTION (ROAD BETWEEN SECTION 6 AND SECTION7), VIA MADDDA SHOPPING ENTERPRISE, TURN RIGHT AT MADADENI BREWERY VIA MOYOMUHLE TAXI RANK, TURN LEFT AT THE ROBOT ENTER ROAD TO OSIZWENI AND UTRECHT VIA NINE MILE STOP, VIA BLAAUBOSCH AREA, TURN RIGHT AT EMPANGENI, TURN LEFT AT HE ROBOT ENTER ROAD TO OSIZWENI AND UTRECHT VIA OHUBIMFUNDO S. P. SCHOOL AND VIA XOLANI HIGH SCHOOL. TURN RIGHT AT ROAD INTERSECTION VIA OSIZWENI BUSINESS ARE, VIA POST OFFICE (OSIZWENI) AND S.A.P.S. STATION, TURN LEFT PROCEED STRAIGHT, TURN RIGHT AT KWAMASHU STOP. TURN LEFT AT MPHAZIMA RESTAURANT AND HLANGANANI SHOPPING CENTRE, PROCEED STRAIGHT, TURN RIGHT AT ROAD INTERSECTION VIA OSIZWENI BUSINESS ARE, VIA POST OFFICE (OSIZWENI) AND S.A.P.S. STATION, TURN LEFT PROCEED STRAIGHT, TURN RIGHT AT KWAMASHU STOP. TURN LEFT AT MPHAZIMA RESTAURANT AND HLANGANANI SHOPPING CENTRE, TURN RIGHT AT TO TOP TANK, TURN LEFT AN MHASKON (SAND SUPPLY DEPORT) VIA LONG HOMES HOUSING, TURN RIGHT AT MATSHEKETSHENI SECTION, VIA KWAMAKHANYA SHOPPING CENTRE, AND MASKOPHASINI, TURN LEFT AT DEPOT. ON THE THIRD ROAD FROM KHUZANI SHOPPING CENTRE, TURN RIGHT AT T.VLIQUOR STORE. PROCEED STRAIGHT VIA KAKALASP			
12.5	FROM NEWCAS ALLEN STREET R621 ROAD TO	PROCEED STRAIGHT TO ARBOR PARK SUBURB, TURN	I RIGHT INTO	EKKER STREET TURN LEFT KIRKLAND STREET, TURN RIGHT INTO N11 ROAD PROCEED STRAIGHT TO BALLENGICH TURN LEFT INTO DANNHAUSER TOWN TURN LEFT TO DANNHAUSER APPROVED

		transport Department: Transport Province of KwaZulu-Natal		GAZETTE LGKZNG38-2022-DEC REGION: ALL
1)	Application Nur	nber: APP0147898	2)	Gazette Number: LGKZNG38-2022-DEC
3)	Applicant: TN M ID NO. 75051253 Association: NC	335084	4)	Applicant Address: P O BOX 1020 MOOI RIVER 3300
5)	Existing Licence ID NO. NOT APF	e Holder: NOT APPLICABLE PLICABLE	6)	Existing Licence Holder Address: NOT APPLICABLE
7)	Type of applicat	ion: NEW OPERATING LICENCE	8)	Operating Licence Number: NOTAVAILABLE
9)	Vehicle Type: O	THER	10)	1 X 21 (SEATED) + 0 (STANDING)
11)	Region: UMGUN	IGUNDLOVU		
12.1	NO.115 TOWN V THE BUS PARKE MAIN AVENUE T TO TURN LEFT (WITH THE SAME PROCEED TO TI GARAGE THEN I UP 2 STAFF MEI THEN TURN RIG SPRING MEADO	HAT'S THE FIRST PICK UP POINT OF 5 STAFF MEME DN 20TH AVENUE PICK UP 4 STAFF MEMBERS THEN ROUTE AND TURN RIGHT TO JOIN 1'T MAIN AVENU JRN LEFT TO ROZZ GREYTOWN ROAD AND TURN F PROCEED TO COMMERCIAL ROAD TURN RIGHT ON MBERS THEN BACK WITH THE SAME ROUTE TO TUR HT TO JOIN N3 SOUTH AND TAKE NOTTINGHAM RC	BERS AND PROCE N PROCEED TO 5 JE TOWARDS R62 RIGHT TO R103 TO I THE ROBOT TO 3 RN RIGHT ON TO DAD TURN OFF TU	T TO 15TH STREET IN BRUNTVILLE LOCATION PROCEEDING TO EED TO 25TH MAIN AVENUE PICK UP 3 STAFF MEMBERS PROCEED TH STREET AND PICK UP 2 STAFF MEMBERS AND TURN BACK 22 GREYTOWN ROAD AND PICK UP 2 STAFF MEMBERS THEN DWARDS MOOI RIVER TOWN PICK UP 1 STAFF MEMBER AT ENGEN JOIN LAWRENCE ROAD TURN RIGHT TO CHURCH ROAD TO PICK R J.O3 THEN PROCEED TO TURN LEFT ON TO 25TH MAIN AVENUE JRN LEFT TO P147 THEN TURN LEFT TO P165 AND PROCEED TO TO TAKE STAFF BACK TO BRUNTVILLE AND MOOI RIVER TOWN

		transport Department: Transport Province of KwaZulu-Natal		GAZETTE LGKZNG38-2022-DEC REGION: ALL
1)	Application Nun	ber: APP0147900	2)	Gazette Number: LGKZNG38-2022-DEC
3)	Applicant: LZ MI ID NO. 85081606 Association: BH		4)	Applicant Address: 82970 KING CETSHWAYO CIRCLE BB SECTION UMLAZI DURBAN KWA-ZULU NATAL 4066
5)	Existing Licence ID NO. NOT APP	• Holder: NOT APPLICABLE LICABLE	6)	Existing Licence Holder Address: NOT APPLICABLE
7)	Type of applicat	ion: NEW OPERATING LICENCE	8)	Operating Licence Number: LGKZN1203000305
9)	Vehicle Type: M	INIBUS	10)	1 X 15 (SEATED) + 0 (STANDING)
11)	Region: NINGIZI	MU 2		
12.1	2206PX2209WC00049169 - SECTION CC TO ISIPINGO / PROSPECTON FROM CC SECTION TAXI RANK INTO SOUTH SPINAL ROAD, LEFT INTO 2104, LEFT INTO 2103 AND PROCEED TO M.R. 60 AND TURN LEFT INTO AND ALONG UMBUMBULU ROAD (M 35) AND PROCEED TO ISIPINGO OR PROSPECTON AS PER ROUTES 6.1 OR 6.2 AND RETURN ALONG THE SAME ROUTE IN REVERSE.			
12.2	2206PY238V1A00049170 - UMLAZI SECTIONAA TO ISIPINGO / PROSPECTON FROM AA SECTION TAXI RANK INTO DINIZULU GROOVE, RIGHT INTO BHUBESI LANE, RIGHT INTO DINGANE AVENUE, RIGHT INTO NGWENYA GROOVE, LEFT INTO BOYI SIMELANE AVENUE, LEFT INTO MPONGELE LANE AND PROCEED TO SIMELANE DRIVE. ENTER SOUTH SPINAL ROAD, LEFT INTO 2104, LEFT INTO 2103 TO MR 60 AND LEFT INTO UMBUMBULU ROAD (M 35) AND PROCEED AS PER ROUTE NO 1.			
12.3	FROM M 35, LEF	0049171 - UMLAZI SECTIONAA TO ISIPINGO T INTO OLD MAIN ROAD, LEFT INTO ALEXANDRA AVE .ONG THE SAME ROUTE IN REVERSE.	NUE, RIGHT IN	TO THOMAS AVENUE AND PROCEED TO ISIPINGO TAXI RANK C

		transport Department: Transport Province of KwaZulu-Natal		GAZETTE LGKZNG38-2022-DEC REGION: ALL
1)	Application Nun	nber: APP0147901	2)	Gazette Number: LGKZNG38-2022-DEC
3)	Applicant: T L N ID NO. 66120652 Association: UN		4)	Applicant Address: 36 INWABI ROAD ISIPINGO RAIL
5)	Existing Licence ID NO. NOT APF	e Holder: NOT APPLICABLE PLICABLE	6)	4133 Existing Licence Holder Address: NOT APPLICABLE
7)	Type of applicat	ion: NEW OPERATING LICENCE	8)	Operating Licence Number: LGKZN1203000820
9)	Vehicle Type: M	INIBUS	10)	1 X 1 (SEATED) + 1 (STANDING)
11)	Region: NINGIZ	MU 2		
12.1	FROM EMAWELI HIMALAYAS RO/ INTO POINT RO/ THE RANK IN RU FROM EMAWELI AND RETURN, T EZIMBUZINI TAX DURBAN TO UM ROAD, INTO CHI SOLOMON MAHI FROM EZIMBUZI RIGHT INTO SOL	AD OFF RAMP, RIGHT INTO HIMALAYAS ROAD, LEFT INTO (AD, RIGHT INTO BAY TERRACE, RIGHT INTO SHEPSTONE F JSSELL STREET WENI TAXI RANK ALONG ANY OF THE ROUTES INTO AND A URNING RIGHT INTO MANGOSUTHU HIGHWAY, LEFT INTO I RANK AND RETURN TO EMAWELWENI TAXI RANK ALONG LAZI (A,B,C & W) "FROM THE TAXI RANK ON RUSSELL STR IEF ALBERT LUTHULI FREEWAY (M4), INTO MANGOSUTHU J LANGU ROAD, AND PROCEED ALONG ANY OF ROUTES IN I INI TAXI RANK, RIGHT INTO PRINCE MCWAYIZENI ROAD, IN LOMON MAHLANGU ROAD, LEFT INTO VENIYENI ROAD AND	CHIEF AL ROAD, LE SIBUSIS THE SAI EET, ALC HIGHWA REVERSE	DNG RUSSELL STREET, LEFT INTO LEOPOLD STREET, INTO MARKET Y (M30) OFF RAMP, INTO MANGOSUTHU HIGHWAY, RIGHT INTO E TO THE STARTING POINT. SISO MADAKANE ROAD, LEFT INTO MANGOSUTHU HIGHWAY,
12.2	FROM EMAWEL	0049307 - UMLAZI TO MANGOSUTHU HIGHWAY ENI TAXI RANK (ON ROAD 2003), ALONG ROAD 2003, RIGHT NTO VENIYENI, RIGHT INTO SOLOMON MAHLANGU, LEFT II		ESSING MABASO ROAD, RIGHT INTO ROAD 336, RIGHT INTO ROAD IGOSUTHU HIGHWAY.
12.3	FROM EMAWEL	0049308 - EMAWELENI TO MANGOSUTHU HIGHWAY WENI TAXI RANK (ON ROAD 2003) ALONG ROAD 2003, LEFT LANGU, LEFT INTO MANGOSUTHU HIGHWAY.	INTO VE	NIYENI ROAD, RIGHT INTO ROAD NO.403 AND RETURN, RIGHT INTO
12.4	FROM THE TAXI LUTHULI FREEW AND PROCEED EZINMBUZINI TO FROM EZIMBUZI	/AY (M4), INTO MANGOSUTHU HIGHWAY (M30) OFF RAMP, ALONG ANY OF ROUTES (1) OR (2) IN REVERSE TO THE ST) UMLAZI (A, B, C & W)	INTO MA ARTING	SISO MADAKANE ROAD, LEFT INTO MANGOSUTHU HIGHWAY,

		transport		CAZETTE
2		transport Department:		GAZETTE
		Transport		LGKZNG38-2022-DEC
	AND	Province of KwaZulu-Natal		REGION: ALL
1)	Application Nun	nber: APP0147908	2)	Gazette Number: LGKZNG38-2022-DEC
3)	Applicant: JE THID NO. 60090357		4)	Applicant Address: 34 GUMTREE ROAD
	Association: KL	IPRIVER TAXI ASSOCIATION		LADYSMITH
5)	Existing Licence ID NO. NOT APF	e Holder: NOT APPLICABLE PLICABLE	6)	3370 Existing Licence Holder Address: NOT APPLICABLE
7)	Type of applicat	ion: NEW OPERATING LICENCE	8)	Operating Licence Number: LGKZN0303001173
9)	Vehicle Type: M		10)	1 X 10 (SEATED) + 0 (STANDING)
11)	Region: UTHUK			
12.1	DOWN OF PASS	ENGERS EN ROUTE.		OVINCE OF KWAZULU-NATAL ONLY. NO PICKING UP OR SETTING
12.2	2202DH2100BF0	0051106 - EZAKHENI TO LADYSMITH/EMNAMBITH	HI	
	P333 ROAD, TUF ROAD, TURN LE STREET, TURN I STREET TURN L	RN RIGHT INTO PIETERS ROAD, TURN LEFT TO H FT INTO NEWCASTLE ROAD AND TURN LEFT INT LEFT INTO CRAWSHAW ROAD INTO LYELL STRE	HELPMEKAAR ROAD TO THOMPSON ROA ET TURN LEFT INTC	ET TURN RIGHT INTO MOSES MABIDA STREET, TURN LEFT INTO , DANSKRAAL LOAD AND OFFLOAD, PROCEED TO HELPMEKAAR D, ILLING ROAD LOAD AND OFF LOAD, TURN RIGHT INTO ALFRED D YELL STREET, ALTERNATIVELY, PROCEED ALONG ALFRED D TURN LEFT INTO KING STEED AND LEFT INTO LYELL STREET AND
		DAD TAXI RANK, TURN RIGHT INTO ALFRED STR D D287 ROAD ALONG D287 OFFLOAD AND LOAD,		NTO NEWCASTLE ROAD N11, TURN LEFT INTO DRIEFONTEIN ROAD, HT INTO ESIDAKENI BURFORD TAXI RANK.
		OFFLOAD AT APPROVED AREAS ONLY.		
12.3		0051107 - EZAKHENI E SECTION TO PIETERS IND	DUSTRIAL AREA.	
		E SUPERMARKET, CHIEF LUTHULI STREET TUR RIGHT INTO RHOLIHLANHLA ROAD, ALONG RHOI		S MABIDA STREET ALONG MOSES MABIDA STREET, ALONG MOSES ETERS INDUSTRIAL AREA.
	OR			
		E SUPERMARKET, CHIEF ALBERT LUTHULI STR D P333 ROAD, ALONG P333 ROAD, INTO PIETERS		ITO MOSES MADIBA STREET, ALONG MOSES MADIBA STREET,
12.4	2202DH2202DH0	0054941 - QINISA TO LADYSMITH/LYELL STREET	TAXI RANK.	
	ROAD TURN RIG NEWCASTLE N1 INTO ALFRED S STREET TURN L OR FROM ALFRED S	INT INTO PIETERS ROAD ALONG PIETERS ROAD 1 ALONG NEWCASTLE ROAD N11 TURN LEFT IN TREET ALONG ALFRED STREET TURN LEFT INTO EFT INTO LYELL STREET TAXI RANK.) TURN LEFT INTO H TO THOMPSON ROA O CRAWSHAW ROAL ALONG MURCHISON	ICK UP OR OFFLOAD PASSENGERS AND PROCEED ALONG QINISA IELPMEKAAR ROAD, ALONG HELPMEKAAR ROAD TURN LEFT INTO ND INTO ILLING ROAD OFFLOAD ALONG ILLING ROAD TURN RIGHT O ALONG CRAWSHAW ROAD INTO LYELL STREET ALONG LYELL I STREET TURN LEFT INTO KING STREET, ALONG KING STREET TREET TAXI BANK
	OUTBOUND. FROM LYELL ST ALONG CRAWSH	REET TAXI RANK TURN LEFT INTO QUEEN STRE HAW ROAD INTO NEWCASTLE ROAD N11 ALONG	EET ALONG QUEEN S NEWCASTLE N11 T	STREET TURN RIGHT INTO LYELL STREET INTO CRAWSHAW ROAD URN RIGHT INTO HELPMEKAAR ROAD ALONG HELPMEKAAR ROAD
12.5		TO PIETERS ROAD ALONG PIETERS ROAD TURN 10051141 - CONDITIONS/RESTRICTIONS	LEFT INTO QINISA	
	PASSENGERS M	1AY BE PICKED UP AND/OR SET DOWN ONLY AT	DESIGNATED TAXI	RANK OR TAXI STOP, WHICH SHALL EXCLUDE BUS STOPS.
		ID TRIP TO DURBAN, NEWCASTLE, DUNDEE, CO AL OF KLIPRIVER UNTIL REACHING THE DESTIN		I NO PASSENGERS MAY BE PICKED UP ENROUTE FROM LEAVING
	ON THE RETURN	N TRIP TO KKLIPRIVER, NO PASSENGERS MAY E	BE SET DOWN UNTIL	REACHING THE MAGISTERIAL DISTRICT OF KLIPRIVER.
		KING ON PRIVATE PROPERTY IS NOT PERMITTE BEFORE ISSUE OPERATING LICENCE.	D WITHOUT PERMIS	SSION OF THE LANDLORD, A COPY OF WHICH MUST BE SUPPLIED
		THE PICKING UP OR SETTING DOWN OF PASSE		COMMON ROUTE, AS CONTEMPLATED BY SECTION 88 (2) (B) OF OUTE IS NOT PERMITTED. A COPY OF SUCH AGREEMENT MUST
		THER ON -STREET OR OFF-STREET, ONLY THE VEHICLES MUST HOLD ELSEWHERE AT DESIGN		EACCOMMODATED IN THE DEMARCATED AREA MAY OCCUPY THE AS.
	RANK PERMITS TOWNS AND CIT		ED IN RESPECT OF	ALL RANKS IN MUNICIPAL ARREARS, IN PARTICULAR MAJOR
	GOOD FAITH AN	D THAT SUCH ROUTE WILL BE INVALID SHOULD) IT TRANSPIRE THA DRRECT OR FALSE I	ONDITION THAT IT HAS BEEN APPROVED AND ALLOCATED IN T THE ROUTE OR PORTION THEREOF WILL, OR HAS CAUSED NFORMATION SUPPLIED TO THE BOARD OR AS A RESULT OF AN E BOARD FOR CORRECTION.
	THE VEHICLE M	UST BE COVERED BY MOTOR VEHICLE INSURA	NCE AS WELL AS PE	RSONAL LIABILITY INSURANCE.

		transport Department: Transport Province of KwaZulu-Natal		GAZETTE LGKZNG38-2022-DEC REGION: ALL
1)	Application Nun	nber: APP0147912	2)	Gazette Number: LGKZNG38-2022-DEC
3)	Applicant: NA M ID NO. 63022005 Association: TH		4)	Applicant Address: 1133 OAKFORD VILLE VERULAM
5)	Existing Licence ID NO. 66102855	e Holder: HM MDUNGE 661080	6)	4339 Existing Licence Holder Address: P O BOX 664 TONGAAT KWA-ZULU NATAL 4400
7)	Type of applicat	tion: DECEASED TRANSFER AND NEW OPERATING	8)	Operating Licence Number: LGKZN1403001102
9)	Vehicle Type: M	INIBUS TAXI	10)	1 X 9-16 (SEATED) + 0 (STANDING)
11)	Region: GREAT	ER NORTH		
12.1	FROM POINT A I TO P98 LOADING PROCEED TO N LOADING TO RE POINT B NTAPH PROCEED THRC	G AND OFF-LOADING TURN RIGHT TO P713 LOADING AND O TAPHUKA PRIMARY SCHOOL POINT B, FROM NTAPHUKA PR ACH NDODEMBI PRIMARY SCHOOL AND RETURN TO POINT UKA, TURN LEFT TO 1515 LOADING AND OFF-LOADING, PP JUGH P713 TO REACH P100 NAD TURN LEFT ON P100 LOADI	FF-LOAI IMARY, BNTAF ROCEED ING ANE	ROBOT TO TODD STREET, LOADING AND OFF-LOADING, PROCEED DING TURNING RIGHT TO D1515 LOADING AND OFF-LOADING, TURN RIGHT TO D1651, TURN RIGHT TO D1649 LOADING AND OFF- PHUKA PRIMARY SCHOOL LOADING AND OFF-LOADING, FROM TO REACH P713, TURN RIGHT LOADING AND OFF-LOADING, FROM O OFF-LOADING, PROCEED TO REACH POINT C NDWEDWE DING TO REACH POINT A IRELAND STREET TAXI RANK IN VERULAM.
12.2	FROM IRELAND LOADING, TURN RIGHT TO REDC LOADING AND C	I RIGHT TO WESTBROOK DRIVE, LOADING AND OFF-LOADIN CLIFFE DRIVE LOADING AND OFF-LOADING , TURN LEFT SPC	NG, PRO DRTS W/	, LOADING AND OFF-LOADING, TURN LEFT TO OAKLANDS DRIVE CEED TO FIREWOOD ROAD LOADING AND OFF-LOADING, TURN AY, RIGHT OAK DRIVE, RIGHT REDCLIFFE DRIVE LEFT TO P521 N THE SAME ROUTE LOADING AND OFF-LOADING TO REACH POINT
12.3	FROM IRELAND LOADING AN OF REACH P100 AN	F-LOADING PASS OSINDISWENI HOSPITAL, PROCEED PASS	S THUME D WITH	ODD STREET, LOADING AND OFF-LOADING, PROCEED TO P98 BELA PRIMARY SCHOOL WITH P98 TURN RIGHT D33 PROCEED TO P100 TO REACH THUBALETHU HIGH SCHOOL, TURN AROUND AT IEET TAXI RANK IN VERULAM.
12.4	FROM IRELAND PROCEED TO P	0053207 - VERULAM TO HAZELMERE DAM: STREET TAXI RANK TURN LEFT AT THE ROBOT TO MOSS S 100 LOADING AND OFF-LOADING TURN LEFT TO P530 AND F D RETURN BACK ON THE SAME ROUTE LOADING AND OFF-I	PROCEE	LOADING AND OFF-LOADING, TURN RIGHT TO SHALMAR ROAD/P79 D TO P239 LOADING AND OFF-LOADING UNTIL YOU REACH THE G TO REACH IRELAND STREET TAXI RANK.

		transport Department: Transport Province of KwaZulu-Natal		GAZETTE LGKZNG38-2022-DEC REGION: ALL
1)	Application Nur	nber: APP0147918	2)	Gazette Number: LGKZNG38-2022-DEC
3)	Applicant: R PU ID NO. 7608240 ⁻ Association: NC	178080	4)	Applicant Address: 12 CARENDULA AVE ACACIAVILLE LADYSMITH 3370
5)	Existing Licence ID NO. NOT APP	e Holder: NOT APPLICABLE PLICABLE	6)	Existing Licence Holder Address: NOT APPLICABLE
7)	Type of applicat	tion: NEW OPERATING LICENCE	8)	Operating Licence Number: NOTAVAILABLE
9)	Vehicle Type: M	INIBUS	10)	1 X 9 (SEATED) + 0 (STANDING)
11)	Region: UTHUK	ELA		
12.1	HOUSE NO.12 C 6H30AM FROM I SMARTIESVILLE AVENUE TURN I TURN LEFT INTT INTO AZLEA RO ONE CHILD DRI' DOWN THE HILL ROSEPARK DRI TURN IN KANDA SCHOOL DROP	EPICK UP ONE CHILD FROM MAHOGANY CRECENT (LEFT WILLOW DRIVE FETCH ONE CHILD MAKE A U-T O VIOLA DRIVE PICK ONE CHILD OPPOSITE ACACIA AD TWO CHILDREN OPPOSITE HERE KRISTSHAN TE VE TO KANDAHAR AVENUE PICK UP ONE CHILD FUT . TURN LEFT RIGHT TURN INTO PLATRAND ROAD PI VE FUTHER DOWN LEFT TURN INTO ZAKIR ROAD PI	ick up one kid u go around the "Urn into Lupin Vale School u Emple Turn Rig "Her up Kandar CK up one Chil CK up one Chil T Turn in Murc	SCHOOL JP THE ROAD TURN LEFT TO PROTEA DRIVE, DRIVE DOWN TO E BAND NEAR SMATIESVILLE MOSQUE DRIVE BACK TO LUPIN I AVENUE THIRD LEFT INTO JASMINE AVENUE PICK UP ONE CHILD P VIOLA ROAD TURN RIGHT INTO PRETORIA DRIVE LEFT TURN HT NEAR ACACIAVALE CLINIC INTO ASTER CRESCENT PICK UP JAR FIRST LEFT TURN INTO CHISTY PLACE PICK UP ONE CHILD, D RIGHT TURN FROM KANDAHAR AVENUE INTO NAHRU D OPPOSITE ISLAMIC SCHOOL LEFT TURN INTO SIMLA ROAD LEFT HISON STREET TURN LEFT AT INTO SHEARER ROAD- EGERTON

		transport Department: Transport Province of KwaZulu-Natal		GAZETTE LGKZNG38-2022-DEC REGION: ALL
1)	Application Nun	nber: APP0147923	2)	Gazette Number: LGKZNG38-2022-DEC
3)	Applicant: T.D k ID NO. 73091954 Association: OS		4)	Applicant Address: P.O. BOX 1840 MADADENI NEWCASTLE KWA-ZULU NATAL 2951
5)	Existing Licence ID NO. NOT APP	e Holder: NOT APPLICABLE PLICABLE	6)	Existing Licence Holder Address: NOT APPLICABLE
7)	Type of applicat	ion: NEW OPERATING LICENCE	8)	Operating Licence Number: LGKZN0103000265
9)	Vehicle Type: M	INIBUS	10)	1 X 15 (SEATED) + 0 (STANDING)
11)	Region: AMAJU	BA		
12.1	2100F62100F500	0047392 - OSIZWENI POST OFFICE TO NEWCASTLE (TEF	RMINUS STRE	ET TAXI RANK)
	LEFT INTO MR48			URN RIGHT INTO OB 2 STREET, TURN LEFT OSIZ 1 STREET, TURN ITO KIRKLAND STREET, TURN RIGHT INTO VOORTREKKER STREET
12.2	2100F521003Q10	0047402 - UTRECHT TO NEWCASTLE		
	FROM UTRECHT RANK IN NEWCA		LEN STREET,	RIGHT INTO VOORTREKKER STREET TO TERMINAS STREET TAXI
12.3	2100F57100LX10	047419 - OSIZWENI TO MADADENI		
	FROM OSIZWEN	II TOWNSHIP ALL UNITS TO MADADENI TOWNSHIP ALL	SECTIONS AI	ND RETURN.
12.4	K2NPR32000882	OL98665 - OSIZWENI TO NEWCASTLE MALL.		
	PICK UP PASSE			PICK UP PASSENGERS REACH THE PLACE CALLED NINE MILES, ROP UP PASSENGERS, RIGHT TO ALLEN STREET, LEFT TO

		transport Department: Transport Province of KwaZulu-Natal		GAZETTE LGKZNG38-2022-DEC REGION: ALL	
1)	Application Num	nber: APP0147930	2)	Gazette Number: LGKZNG38-2022-DEC	
3)	Applicant: HP M ID NO. 55030355 Association: MA		4)	Applicant Address: P.O BOX 141367 MADADENI KWAZULU-NATAL 2951	
5)	Existing Licence ID NO. NOT APP	• Holder: NOT APPLICABLE LICABLE	6)	Existing Licence Holder Address: NOT APPLICABLE	
7)	Type of applicat	ion: NEW OPERATING LICENCE	8)	Operating Licence Number: LGKZN0103000501	
9)	Vehicle Type: M	INIBUS	10)	1 X 15 (SEATED) + 0 (STANDING)	
11)	Region: AMAJUE	ЗА			
12.1	FROM NEWCSTL TURN RIGHT EN	TER ALLEN STREET PROCEED STRAIGHT, TURN RIGHT TO N11 PASS LADYSMITH INTO N3 DROP OFF HARRISMITH AN	N11 PAS	NTO VOORTREKKER STREET, TURN LEFT TO KIRKLAND STREET, SS LADYSMITH INTO N3 DROP OFF HARRISMITH AND STRAIGHT, EED TO QWAQWA TAXI RANK AND RETURN WITH PASSENGERS	
12.2	2202BQ1205S210055712 - NEWCASTLE TO VREENIGING. FROM NEWCASTLE TAXI RANK IN TERMINUS STREET LEFT VOORTREKKER STREET TURN LEFT KIRKLAND STREET INTO ALLEN STREET LEFT INTO R34 RIGHT INTO R103 LEFT INTO N3 LEFT INTO R54 LEFT INTO GENERAL HERTZORG ROAD LEFT INTO UNION LEFT TO VEREENING TAXI RANK AN RETURN.				
12.3	FROM NEWCAST LEFT INTO R103	0055713 - NEWCASTLE TO BLOEMFONTEIN. ILE TAXI RANK IN TERMINUS STREET LEFT VOORTREKKEF TURN RIGHT INTO R714 TURN LEFT INTO R26 CORNER OF IFONTEIN TAXI RANK AND RETURN.	r turn i Oxfori	LEFT KIRKLAND STRET INTO ALLEN STREET LEFT INTO R34 TURN D & GOLD STREET TO BETHLEHEM PROCEED TO WELKOM AND	
12.4	2202BQ1205GJ1	0055707 - NEWCASTLE TO JOHANNESBURG			
	NEWCASTLE TO) JOHANNESBURG / BARAGWANATH.			
	FROM NEWCASTLE APPROVED TAXI RANK, PROCEED ACROSS TERNINUS STREET INTO VOORTREKKER STREET, TURN LEFT TO KIRKLAND STREET, TURN LEFT TO ALLEN STREET, TURN LEFT TO MEMEL ROAD FROM MEMEL ROAD JOIN R34 AND THEN PROCEED UP TO N3 AND THEN RIGHT TO JOHANNESBURG. PROCEED WITH N3 LEFT INTO M2 WEST AND THEN OFF-RAMP LEFT INTO HARROW ROAD AND THEN LEFT INTO MOSELEY ROAD, STREET, TURN RIGHT INTO END STREET INTO JEPPE STREET RIGHT INTO VONVEILEGH THEN LEFT INTO PLEIN STREET AND THEN TURN RISSIK STREET, TURN RIGHT BEVIERS STREET TURN LEFT INTO WANDERERS STREET LEFT INTO PARK CITY TAXI RANK. FROM N3 TURN LEFT INTO N12 TURN LEFT INTO OLD POTCHESTROOM ROAD TURN LEFT INTO BARAGWANATH RANK.				
12.5	2202BQ2207WL1	0055708 - NEWCASTLE TAXI RANK TO PIET RETIEF.			
	FROM NEWCASTLE TAXI RANK ENTER TERMINUS STREET, TURN RIGHT AT VOORTREKKER STREET, PROCEED STRAIGHT TURN LEFT AT KIRKLAND STREET, TURN LEFT INTO ALLEN STREET PROCEED STRAIGHT, TURN LEFT NEAR R T L OFFICE INTO N11 ROAD PROCEED STRAIGHT, TURN RIGHT AT DE KOCK STREET INTO R543, PROCEED STRAIGHT VIA VUKUZAKHE TOWNSHIP PROCEED ALONG R543 ENTER VAN REBEEK STREET AT WAKKERSTROOM ENTER R543 PROCEED STRAIGHT VIA ZUIDEND STREET PROCEED STRAIGHT TURN LEFT INTO WESTEND STREET ENTER APPROVED PIET RETIEF TAXI RANK, RETURN WITH SAME ROUTE TO NEWCASTLE.				
12.6	2202BQ81005G1	0055709 - NEWCASTLE TO ERMELO.			
	FROM NEWCASTLE TAXI RANK LEFT KIRKLAND LEFT ALLEN INTO N11 ERMELO TAXI RANK AND RETURN. NO LOADING AND OFFLOADING ALONG N11 UNTIL ERMELO TAXI TANK AND RETURN.				
12.7	2202BQ8203DN1	0055710 - NEWCASTLE TO STANDERTON.			
		ILE TAXI RANK LEFT VOORTREKKER STREET TURN LEFT K AXI RANK AND RETURN.	IRKLAN) STREET INTO ALLEN STREET LEFT N11 INTO R23 LEFT TO	
12.8	2202BQ1203D510	0055711 - NEWCASTLE TO SPRINGS.			
		ILE TAXI RANK LEFT VOORTREKKER STREET TURN LEFT K PROCEED TO BULFOUR TURN LEFT NIGEL TO SPRINGS TAX) STREET INTO ALLEN STREET LEFT N11 INTO R23 LEFT TO AND RETURN.	

		transport Department: Transport Province of KwaZulu-Natal		GAZETTE LGKZNG38-2022-DEC REGION: ALL			
1)	Application Nun	nber: APP0147941	2)	Gazette Number: LGKZNG38-2022-DEC			
3)	Applicant: KW X ID NO. 97111757 Association: PC		4)	Applicant Address: P.O BOX 2011 POMEROY 3020			
5)	Existing Licence ID NO. NOT APF	e Holder: NOT APPLICABLE PLICABLE	6)	Existing Licence Holder Address: NOT APPLICABLE			
7)	Type of applicat	tion: NEW OPERATING LICENCE	8)	Operating Licence Number: LGKZN0203000173			
9)	Vehicle Type: M		10)	1 X 13 (SEATED) + 0 (STANDING)			
11)	Region: UMZIN	YATHI					
12.1	2001BC2001BC0	2001BC2001BC00053078 - POMEROY TO TUGELA FERRY.					
	FROM POMERO	Y TAXI (SHEPSTONE STREET) TURN LEFT ONTO R33 FOLLO	DW R33 T	TO TUGELA FERRY TAXI RANK OFF- LOAD & LOAD AND RETURN			
12.2	2001BC11008Z10053076 - APPROVED ROUTES POMEROY TAXI ASSOCIATION POMEROY TO JOHANNESBURG: ALTERNATIVE 1 FROM: POMEROY TAXI RANK (SHEPSTONE STREET) TURN RIGHT INTO R33 POMEROY FOLLOW R33 TO HELPMEKAAR, FOLLOW R33 TO WILSON STREET, DUNDEE, FROM WILSON ST TURN LEFT INTO VICTORIA STREET (R68), FROM VICTORIA STREET TURN RIGHT INTO KARL LANDMAN STREET (R68), FROM KARL LANDMAN STREET FOLLOW R68, FROM R68 TURN RIGHT INTO R621, FOLLOW R621 TO HATTINGSPRUIT, FROM HATTINGSPRUIT FOLLOW R621 TO DANNHAUSER, FROM DANNHAUSER FOLLOW R621 TO N11 TURN RIGHT ONTO N11 FOLLOW N11 TO NEWCASTLE, FROM NEWCASTLE TURN LEFT ONTO R34 (MEMEL), FOLLOW R34 TO MEMEL, FOLLOW R34 TO VREDE, FOLLOW R34 TO COMELIA (R103), FOLLOW R103 TO VILLERS, FROM VILLERS TURN RIGHT ONTO N3, FOLLOW N34 TO HEDELBURG, FOLLOW N3 TO JOHANNESBURG, FROM N3 TURN LEFT ONTO M2, FROM M2 OFF- RAMP ONTO SIEMERT ROAD (M31), FROM SIMERT ROAD (M31) FOLLOW INTO END STREET, FROM END STREET OF RAMP ONTO ANDERSON STREET, FROM ANDERSON STREET TO NUGGET STREET, FROM NDEGET STREET, FROM STREET (R24), FROM COMMISSIONER STREET TURN RIGHT INTO RISSIK STREET (M9), FROM NIGGET STREET TURN LEFT INTO COMMISSIONER STREET, FROM DAVDERSON, STREET TO NUGGET STREET TURN LEFT INTO DEVILLERS STREET, FROM DANDERSON STREET TO NUGGET STREET TURN LEFT INTO ANDERSET, FROM ANDERSON STREET TO NUGGET STREET TURN LEFT INTO ANDERSET, FROM MANDERSET AND RIGHT INTO RISSIK STREET (M9), FROM NIGGET STREET TURN LEFT INTO ANDERST STREET, FROM DEVILLERS STREET TURN LEFT INTO WANDERERS, FROM WANDERERS TURN LEFT INTO NOORD STREET JOHANNESBURG RAILWAY STATION TAXI RANK.						
	RETURN. POMEROY TO JOHANNESBURG. ALTERNATIVE 2 FROM POMEROY TAXI RANK (SHEPSTONE STREET) TURN RIGHT INTO R33 POMEROY, FOLLOW R33 TO HELPMEKAAR, FOLL TO WILSON STREET, DUNDEE, FROM WILSON STREET TURN LEFT INTO VICTORIA STREET (R68), FROM VICTORIA STREET TURN RIGHT INTO LANDMAN STREET (R68), FROM KARL LANDMAN STREET FOLLOW R68, FROM R68 TURN RIGHT INTO R621 FOLLOW R621 TO HATTINGSPRUI' HATTINGSPRUIT FOLLOW R621 TO DANNHAUSER, FROM DANNHAUSER FOLLOW R621 TO N11, TURN RIGHT N11, FOLLOW N11TO NEWCASTI BYPASS, FROM NEWCASTLE BYPASS FOLLOW N11 TO VOLKSRUS (LAINGSNEK STREET), FROM LAINGSNEK STREET TURN LEFT INTO JOUBI STREET, FROM JOUBERT STREET TURN RIGHT INTO DAN PIENAAR STREET (R543), FROM DAN PIENAAR STREET TURN LEFT INTO JOUB STREET, FROM KOG STREET EXIT STANDERTON ON R23 FOLLOW R23 PAS GREYLINGSTAD, FOLLOW R23 PASS BALFOUR, FOLLOW R23 TO HEILDELBURG, AT HEILDELBURG TURN RIGHT ONTO N3 JOHANNESBURG, FOLLOW N3 TO JOHANNESBURG, FROM N3 TURN LEFT ONTO M2, OFF RAMP ONTO SIEMERT ROAD (M31), FROM SIEMERT ROAD (M31) FOLLOW INTO END STREET						
12.3	COLORED STREET FOR SIENCETT FOR SIENCETT FOR SIENCETT FOR SIENCETT FOR SIENCETT FOR STREET 2001BC2207BP10053084 - POMEROY TO DUNDEE FROM POMEROY TAXI RANK (SHEPSTONE STREET) TURN LEFT ONTO R33 FOLLOW R33 TO HELPMEKAAR, FOLLOW R33 TO WILSON STREET, DUNDEE, FROM WILSON STREET (R68) TURN RIGHT INTO VICTORIA STREET (R68), FROM VICTORIA STREET (R68) TURN LEFT INTO TAXI RANK OFF LOCAL AND LOAD AND RETURN.						

×		transport		
2		transport Department:		GAZETTE
		Transport		LGKZNG38-2022-DEC
	AND AND AND A	Province of KwaZulu-Natal		REGION: ALL
1)	••	nber: APP0147948	2)	Gazette Number: LGKZNG38-2022-DEC
3)	Applicant: ZE N ID NO. 7308265 Association: N		4)	Applicant Address: G2596 XOLANI NGCOBO WALK NTUZUMA T/SHIP KWAMASHU
5)	Existing Licence ID NO. NOT API	e Holder: NOT APPLICABLE PLICABLE	6)	4360 Existing Licence Holder Address: NOT APPLICABLE
7)	Type of applica	tion: NEW OPERATING LICENCE	8)	Operating Licence Number: LGKZN1403001368
9)	Vehicle Type: N		10)	1 X 15 (SEATED) + 0 (STANDING)
11)	Region: GREAT			
12.1	FROM THE STA 4 WITHIN NTUZ HIGHWAY RIGH DRIVE RIGHT IN ROAD AND PRO INTO THE M41 /	JMA TOWNSHIP ALONG ITHENDELE DRIVE LEF T INTO INTO M41 LEFT INTO UMHLANGA ROCKS ITO LIGHT HOUSE ROAD LEFT INTO AN ON RAM	EAR KWANOZAZA SH T INTO NTUZUMA AO S DRIVE INTO LIGHT IP TO THE M4 RIGHT	OPPING CENTRE ALONG ANY OF THE INNER CIRCLE ROUTES 1 TO CCESS ROAD INTO INDUSTRIAL PARK ROAD LEFT INTO PHOENIX HOUSE ROAD LEFT INTO TANAGER WAY RIGHT INTO LAGOON INTO ARGYLE ROAD LEFT INTO UMGENI ROAD LEFT INTO UMGENI LTERNATIVE ROUTE ALONG THE M25 LEFT INTO THE N2 RIGHT
12.2				LEFT INTO NYALA ROAD, INTO ITHENDELE DRIVE AND PROCEED
	TO THE INNER 6.1.1 ALTERNAT FROM KWAMAS INGCEBO DRIVI	CIRCLE ROUTES WITHIN NTUZUMA AND TO THE IVE ROUTE IHU MAIN TAXI RANK ON MALANDELA ROAD, INT 5. RIGHT INTO IBHUCU DRIVE, RIGHT INTO UMB	E RANK ON ITHENDE TO BHEJANE ROAD, BHALANE, RIGHT INT	
	6.2. BESTER'S 1 FROM BESTER' ROUTE(S) 1 TO 6.3. KWAMASHU	AXI RANK TO NTUZUMA S TAXI RANK, LEFT INTO NTUZUMA ACCESS RO 4 ABOVE, AND TO THE END POINT ON ITHENDE J CROSSROADS TO NTUZUMA	OAD, RIGHT INTO ITH ELE DRIVE AND BHE	ENDELE DRIVE AND PROCEED TO ANY OF THE INNER CIRCLE
	ROAD, RIGHT IN			LE ROUTE(S) 1 TO 4 ABOVE, UNTIL THE END POINT ON ITHENDELE
12.3	FROM ITHENDE RIGHT INTO KW	AMASHU HIGHWAY (M25) INTO NORTH COAST I	ROAD INTO UMGENI	G ANY OF ROUTES (S) 1 TO 4 ABOVE INTO NTUZUMA ACESS ROAD ROAD (PROCEED TO SOLDIER'S WAY AND TO SOLDIER'S WAY TAXI ITENARY ROAD AND PROCEED TO CENTENARY ROAD TAXI RANK.
	ROUTES 1 TO 4		T INTO THE N2 LEFT	G ANY OF THE INNER CIRCLE ROUTES WITHIN NTUZUMA AS PER INTO INANDA ROAD (M21) INTO SEA COW LAKE ROAD RIGHT INTO
		TING POINT IN 1.1 ABOVE INTO KWAMASHU HIG (M19) ALONG UMGENI ROAD AND PROCEED TO		NTO THE N2 LEFT INTO INANDA ROAD (M21) OFF RAMP LEFT INTO S IN 1.1
	OLD DUTCH RC) THE N2 ALONG THE N2 LEFT INTO THE N3 ALONG THE N3 INTO ROAD TAXI RANK OR INTO ALICE STREET RIGHT INTO SOLDIER'S
	ROAD RIGHT IN	TO BRICKHILL ROAD INTO POINT ROAD RIGHT I	INTO BAY TERRACE FIELD STREET AND	NORTH COAST ROAD INTO UMGENI ROAD LEFT INTO ARGYLE RIGHT INTO STANGER STREET LEFT INTO ORDNANCE ROAD LEFT PROCEED TO SOLDIER'S WAY TAXI RANK OR INTO LEOPOLD O CENTENARY ROAD TAXI RANK.
12.4	2206MY2206RK	00049296 - NTUZUMA TO PINETOWN		
	WITHIN NTUZUI	MA TOWNSHIP ALONG ITHENDELE DRIVE LEFT I	INTO NTUZUMA ACC	CENTRE ALONG ANY OF THE INNER CIRCLE ROUTES 1 TO 4 EDD ROAD RIGHT INTO KWAMASHU HIGHWAY (M25) TURN RIGHT O UMGENI ROAD (M19) INTO ST JOHNS AVENUE RIGHT INTO OLD TO THE END POINT ON HILL STREET.
	FROM THE STA			T INTO THE N2 ALONG THE N2 INTO THE N3 INTO THE M13 RIGHT PROCEED TO THE END POINT ON HILL STREET.
	FROM THE STA VOLEK ROAD LI ESCOM ROAD F LEFT INTO MAL INTO HILL STRE	EFT INTO SHEPSTONE ROAD LEFT INTO REGEN RIGHT INTO OLD MAIN ROAD RIGHT INTO TRAFF COLM ROAD LEFT INTO ALBERT ROAD LEFT INT ET AND PROCEED TO THE TAXI RANK ON HILL	NT STREET RIGHT IN FORD ROAD LEFT IN TO ALEXANDER ROA	T INTO UMGENI ROAD (M19) ALONG THE M19 RIGHT INTO OTTO TO CHELSEA AVENUE LEFT INTO CHELSEA AVENUE LEFT INTO TO HILLCLIMB ROAD LEFT INTO KYALAMI ROAD INTO CIRCUIT ROAD D LEFT INTO OLD MAIN ROAD RIGHT INTO MOODIE STREET RIGHT
12.5		00049297 - NTUZUMA TO VERULAM		
	WITHIN NTUZUI M25 LEFT INTO	MA TOWNSHIP ALONG ITHENDELE DRIVE LEFT I	INTO NTUZUMA ACC	10PPING CENTRE ALONG ANY OF THE INNER CIRCLE ROUTES ESS ROAD RIGHT INTO KWAMASHU HIGHWAY (M25) ALONG THE INTO WICK STREET LEFT INTO IRELAND STREET AND PROCEED TO
			AD INTO INDUSTRIA	PARK ROAD LEFT INTO PHOENIX HIGHWAY LEFT INTO R102 AND
	RESTRICTION:	NO PICKING UP OF PASSENGERS ON PHOENIX	HIGHWAY.	



transport

Department: Transport **Province of KwaZulu-Natal**

GAZETTE LGKZNG38-2022-DEC REGION: ALL

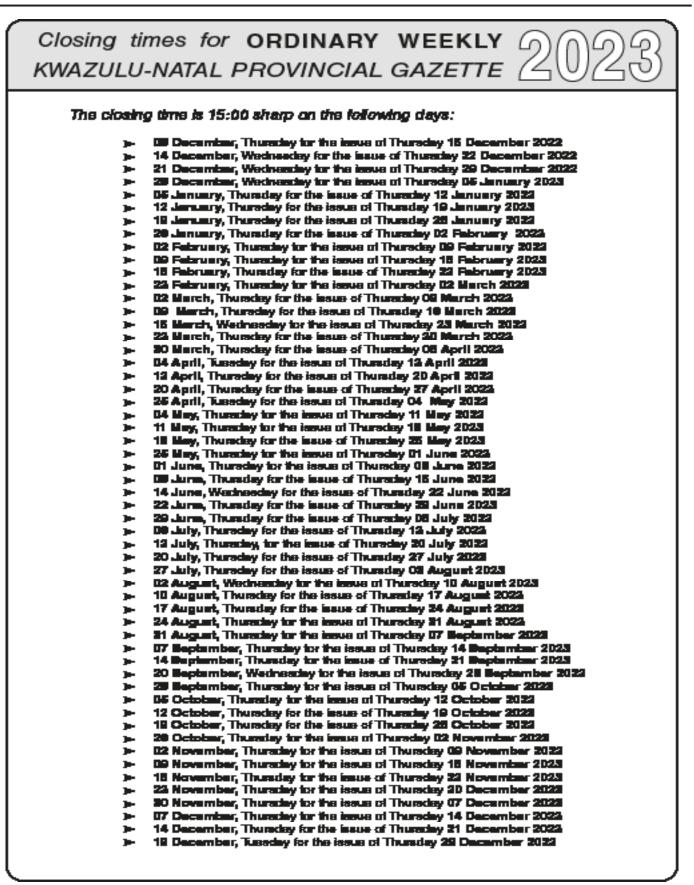
12.6 21004R2206MY00049299 - DURBAN TO NTUZUMA

FROM SOLDIER'S WAY TAXI RANK RIGHT INTO FIELD STREET INTO ALBERT STREET INTO UMGENI ROAD INTO NORTH COAST ROAD INTO KWAMASHU HIGHWAY (M25) LEFT INTO NTUZUMA ACCESS ROAD ALONG NTUZUMA ACCESS ROAD RIGHT INTO ITHENDELE DRIVE AND PROCEED TO NTUZUMA ALONG ANY OF THE INNER CIRLE ROUTES WITHIN NTUZUMA.

FROM CENTENARY ROAD TAXI RANK RIGHT INTO MARKET ROAD LEFT INTO ALICE STREET LEFT INTO ALBERT STREET INTO UMGENI ROAD INTO NORTH COAST ROAD INTO KWAMASHU HIGHWAY (M25) AND PROCEED TO THE END POINT ALONG ROUTES IN 5.1 ABOVE.

FROM SOLDIER'S WAY TAXI RANK RIGHT INTO FIELD STREET LEFT INTO LEOPOLD STREET INTO CANONGATE ROAD OR FROM CENTENARY ROAD TAXI RANK RIGHT INTO MARKET ROAD RIGHT INTO LEOPOLD STREET INTO CANONGATE ROAD INTO THE WESTERN FREEWAY (N3) INTO THE N2 LEFT INTO KWAMASHU HIGHWAY (M25) AND PROCEED TO THE END POINT ALONG ROUTES IN 5.1 ABOVE.

		transport		GAZETTE				
Q		Department:		LGKZNG38-2022-DEC				
4		Transport Province of KwaZulu-Natal		REGION: ALL				
1)	Application Nur	mber: APP0147952	2)	Gazette Number: LGKZNG38-2022-DEC				
3)	Applicant: PZ MTHEMBU ID NO. 7503100426085 Association: KWAMNYANDU TAXI OWNERS ASSOCIATION		4)	Applicant Address: U1512 MEYIWA AVENUE UMLAZI 4066				
5)	Existing Licenc ID NO. NOT APP	e Holder: NOT APPLICABLE PLICABLE	6)	Existing Licence Holder Address: NOT APPLICABLE				
7)	Type of applica	tion: NEW OPERATING LICENCE	8)	Operating Licence Number: LGKZN1203000969				
9)	Vehicle Type: N	IINIBUS TAXI	, 10)	1 X 9-16 (SEATED) + 0 (STANDING)				
11)	Region: NINGIZ	MU 2						
12.1	2206QB21004R0	00049767 - UMLAZI SECTION Z TO DURBAN METRO						
	RIGHT INTO 107 LEFT INTO MR6	FROM Z RANK JOIN ROAD 2403 TO PHASE 4.5.6.7.8, LEFT INTO ROAD 2456 INTO ROAD 2474 AND RETURN ALONG ROAD 2456, RIGHT INTO ROAD 2403, RIGHT INTO 107159, RIGHT INTO SOUTH SPINAL ROAD, TURN INTO (MR60), UMBUMBULU ROAD TO Y SECTION PHILANI AREA AND RETURN, TURN LEFT INTO MR60, RIGHT INTO ROAD 2103 U SECTION, TURN LEFT INTO ROAD 2108, RIGHT INTO MAYIBUYE DRIVE, TURN LEFT INTO GUM TREE CRESCENT, JOIN MAYIBUYE DRIVE AND PROCEED AS PER ROUTE 5.						
12.2	2206QB21004R0	00049768 - UMLAZI SECTION Z TO DURBAN METRO						
		LEFT JOIN UMDLEBE ROAD, RIGHT INTO ROAD 1603		INTO ROAD 1603, TURN RIGHT INTO UMDLEBE ROAD, RIGHT INTO 33, 1702, UNIT 17, TURN RIGHT, JOIN MANGOSUTHU HIGHWAY AND				
12.3	2206QB21004R00049765 - UMLAZI SECTION Z TO DURBAN METRO FROM Z RANK, JOIN SPINAL ROAD, TURN RIGHT INTO SIMELNANE ROAD, TURN RIGHT INTO DINIZULU GROVE, TURN RIGHT INTO BHUBESI PLACE AA, TURN RIGHT INTO NGWENYA GROVE, TURN RIGHT INTO BOYI SIMELANE AVENUE, LEFT INTO MUGABE ROAD, LEFT INTO SOUTH SPINAL ROAD AND PROCEED AS PER ROUTE 5.							
12.4	2206QB21004R0	2206QB21004R00049766 - UMLAZI SECTION Z TO DURBAN METRO						
	SECTION, SOUT	ΓΗ SPINAL ROAD, TURN ΙΝΤΌ BHAMBATHA STREET, E LN, TURN RIGHT INTO MAFUKUZELA STREET, TURI	TURN INTO SHA N LEFT INTO MS	AA AND RETURN RIGHT INTO SOUTH SPINAL ROAD TO CC KA CIRCLE (BB). TURN RIGHT INTO BHAMBATHA STREET, TURN QHOBOZA CRESCENT, TURN LEFT INTO MNYANDU ROAD, TURN LEFT INTO SOUTH SPINAL ROAD AND PROCEED AND PROCEED AS				
12.5	2206QB21004R0	00049769 - UMLAZI SECTION Z TO DURBAN METRO						
	ROAD, TURN RI TURN LEFT INT JOIN M4 FREEW	GHT INTO ROAD 2403, INTO MAYIBUYE STREET, TUF O ROAD 421 AND JOIN MANGOSUTHU HIGHWAY, V R	RN LEFT INTO PH OBOT, PASS EZ ND, TURN LEFT I	ENZANGAKHONA CLOSE AND RETURN RIGHT INTO SOUTH SPINAL HAMBILI ROAD, P SECTION, TURN RIGHT INTO MAYIBUYE DRIVE, IMBUZINI, PASS MSHIYENI HOSPITAL, PASS REUNION, JOIN M30, NTO FIELD STREET, TURN LEFT INTO PINE STREET, ALONG N REVERSE.				
	5.2. FROM Z RANK JOIN MKHIWANE STREET, LEFT INTOMAYIBUYE DRIVE, TURN RIGHT INTO ROAD 1603, INTOEPHRAIM MDALA INTO MAPHUMULO ROAD, RIGHT INTOMANGOSUTHU HIGHWAY TO SOUTH COAST ROAD PASS WEMA, MOBENI, CLAIRWOOD, LEFT INTO EDWIN SWALES VCDRIVE RIGHT INTO SARNIA ROAD, INTO UMBILO ROAD, RIGHTINTO BEREA ROAD, LEFT INTO WARWICK AVENUE, RIGHT INTO ALICE STREET, RIGHT INTO MARKET ROAD AND PROCEED TO MARKET RANK 101/50, AND RETURN.							
	5.3. FROM MANGOSUTHU HIGHWAY, RIGHT INTO ROAD NO.12 AND PROCEED TURNING LEFT INTO EZIMBUZINI TAXI RANK OR PROCEED JOINING OLD SOUTH COAST ROAD, RIGHT INTO SOUTH COAST ROAD, PROCEED TO JOIN M4 INKOSI ALBERTLUTHULI FREEWAY AND PROCEED TO RANK 101/50.							
	5.4. FROM MANGOSUTHU HIGHWAY TURN LEFT INTO OFF RAMP "TO MSHIYENI HOSPITAL AND TURNING LEFT INTO AN ONRAMP TO MANGOSUTHU HIGHWAY INTO SOUTH COAST ROAD AND PROCEED TO THE M4 (INKOSI ALBERT LUTHULI FREEWAY). LEFT INTO MOORE ROAD OFF RAMP INTO WARWICK AVENUE, RIGHT INTO ALICE STREET, RIGHT INTO MARKET ROAD AND PROCEED TO RANK 101/50 ON MARKET ROAD.							
	ALTERNATIVE	ALTERNATIVE						
	ROAD, INTO LEO	5.5. FROM M4 RIGHT INTO WEST STREET INTO POINT ROAD, RIGHT "INTO BAY TERRACE, RIGHT INTO STANGER STREET, LEFT INTO ORDNANCE ROAD, INTO LEOPARD STREET, INTO WARWICK AVENUE, RIGHT INTO ALICE STREET, RIGHT INTO MARKET ROAD AND PROCEED TO RANK 101/50 ON MARKET ROAD AND RETURN SUBSTANTIALLY ALONG THE SAME ROUTE IN REVERSE.						
	5.6. FROM M4 LEFT INTO MOORE ROAD OFF RAMP INTO WARWICK "AVENUE, RIGHT INTO ALICE STREET, RIGHT INTO GREYSTREET, RIGHT INTO QUEEN STREET AND PROCEED TO RANK ON QUEEN OUTSIDE THE CATHEDRAL, RANK 101 AND RETURN SUBSTANTIALLY ALONG THE SAME ROUTE IN REVERSE.							



Printed by and obtainable from the Government Printer, Bosman Street, Private Bag X85, Pretoria, 0001. Contact Centre Tel: 012-748 6200. eMail: info.egazette@gpw.gov.za Publications: Tel: (012) 748 6053, 748 6061, 748 6065