

# KwaZulu-Natal Province KwaZulu-Natal Provinsie Isifundazwe saKwaZulu-Natali

# Provincial Gazette • Provinsiale Koerant • Igazethi Yesifundazwe

(Registered at the post office as a newspaper) • (As 'n nuusblad by die poskantoor geregistreer) (Irejistiwee njengephephandaba eposihhovisi)

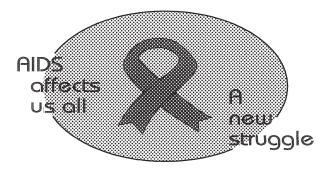
Vol: 17

#### **PIETERMARITZBURG**

23 FEBRUARY 2023 23 FEBRUARIE 2023 No: 2513

# **P**ART **1** OF **4**

# We all have the power to prevent AIDS



Prevention is the cure

AIDS HEWUNE

0800 012 322

DEPARTMENT OF HEALTH

N.B. The Government Printing Works will not be held responsible for the quality of "Hard Copies" or "Electronic Files" submitted for publication purposes





## **IMPORTANT NOTICE:**

THE GOVERNMENT PRINTING WORKS WILL NOT BE HELD RESPONSIBLE FOR ANY ERRORS THAT MIGHT OCCUR DUE TO THE SUBMISSION OF INCOMPLETE / INCORRECT / ILLEGIBLE COPY.

No future queries will be handled in connection with the above.

#### Contents

	Ga	zette	Page
No.		Vo.	No.
	MUNICIPAL NOTICES • MUNISIPALE KENNISGEWINGS		
235	Local Government: Municipal Property Rates Act, 2004 (Act no 6 of 2004): Public notice of general valuation roll 01 July 2023 to 30 June 2028	2513	3
236	Local Government: Municipal Property Rates Act, 2004 (Act no 6 of 2004): Emadlangeni Local Municipality: Calling for inspection of general valuation roll 2023-2028 and lodging of objections	2513	4
	PROVINCIAL NOTICES • PROVINSIALE KENNISGEWINGS		
426	KZN Gaming and Betting Act (No. 08 of 2010 as amended): Notice of applications received for amendment of licence conditions; and notice of final awards of Bookmaking Rights	2513	5
426	KZN Wet op Dobbelary en Weddery (No. 08 van 2010 soos gewysig): Aansoeke om wysiging van lisensievoorwaardes	2513	9
427	National Road Traffic Act (93/1996): Appointment of a New Registering Authority	2513	12
427	Nasionale Padverkeerswet (93/1996): Aanstelling van Nuwe Registrasie-owerheid	2513	13
428	Road Carrier Permit: KwaZulu-Natal	2513	14

# MUNICIPAL NOTICE • MUNISIPALE KENNISGEWINGS MUNICIPAL NOTICE 235 OF 2023



# **DANNHAUSER MUNICIPALITY NOTICE NUMBER: 06/02/2023**

SECTION 49 NOTICE: PUBLIC NOTICE OF GENERAL VALUATION ROLL 01 JULY 2023 TO 30 JUNE 2028 FOR INSPECTION AND LODGING OF OBJECTIONS IN RESPECT OF THE LOCAL GOVERNMENT: MUNICIPAL PROPERTY RATES ACT 2004, (ACT NO. 6 OF 2004)

Notice is hereby given in terms of section 49(1)(a)(i) of the Local Government: Municipal Property Rates Act,2004( Act no 6 of 2004),hereinafter referred to as the 'Act' that the General valuation roll for the financial year's 2023 to 2028 is open for public inspection at the Municipal Offices, 08 church street, Dannhauser; Dannhauser Library at 08 church street dannhauser, as well as on the municipality's website <a href="www.dannhauser.gov.za">www.dannhauser.gov.za</a> from 13 February 2023 to 30 March 2023.

An invitation is hereby made in terms of section 49 (1) (a) (ii) of the Act inviting every person who wishes to lodge an objection in respect of any matter in, or omitted from, the roll to do so in the prescribed manner and within the stated period. Attention is specifically drawn to the fact that in terms of section 50 (2) of the Act an objection must be in relation to a specific individual property and not against the valuation roll as such

You are required to follow the policy and procedures of lodging an objection and an appeal as determined by legislation and the municipality from time to time.

The forms for lodging an objection are obtainable by download from the municipality's website: <a href="www.dannhauser.gov.za">www.dannhauser.gov.za</a> or municipal offices and must be completed, scanned and retuned by email to <a href="mailto:thandekak@dannhauser.gov.za">thandekak@dannhauser.gov.za</a> or sent by courier service at your own cost to 8 church street, Dannhauser, 3080, no later than **30 March 2023.** 

The onus rests on the objector to ensure that the municipality receives the completed objection form and any submission documents within the stated period. **Late objections will not be valid** - objections received after the closing end date of the stated period will not be valid and will not be processed by the municipality or the municipal valuer.

For enquiries please contact Ms. NTP Koza at 8 church street, Dannhauser, 3080, or email <a href="mailto:thandekak@dannhauser.gov.za">thandekak@dannhauser.gov.za</a> or telephonically on 034 621 2666 ext. 717 during working hours, between 07H30 and 16H00 with lunch interval from 13H00 to 13H30, Monday to Friday and visit the website <a href="mailto:www.dannhauser.gov.za">www.dannhauser.gov.za</a> for further details on the "public notice of valuation rolls" issued in terms of section 49 of the Local Government: Municipal Property Rates Act, 2004 (Act No. 6 of 2004).

S CELE MUNICIPAL MANAGER

22-1

#### **MUNICIPAL NOTICE 236 OF 2023**



# EMADLANGENI LOCAL MUNICIPALITY

#### **PUBLIC NOTICE**

# CALLING FOR INSPECTION OF GENERAL VALUATION ROLL 2023-2028 AND LODGING OF OBJECTIONS

Notice is hereby given in terms of Section 49(1) (a) (i) read together with Section 78 (1) (2) of the Local Government Municipal Property Rates Act, 2004 (Act No.6 of 2004), hereinafter referred to as the "Act", that the general valuation roll 2023-2028 is open for public inspection at the Municipal Office Help Desk, Municipal Library and on the website <a href="www.emadlangeni.gov.za">www.emadlangeni.gov.za</a> from 9 February 2023 to 30 March 2023 during office hours.

An invitation is hereby made in terms of Section 49(1) (a) (i) read together with Section 78 (1) (2) of the Local Government Municipal Property Rates Act, that any owner of a property or other person who desires may lodge an objection with the Municipal Manager in respect of any matter reflected in, or omitted from the general valuation roll within the above mentioned period. Attention is specifically drawn to the fact that in terms of Section 50(2) of the Act, an objection must be in relation to a specific individual property and not against the valuation roll as such.

The form for the lodging of objections is obtainable at the following address: 34 Voor Street, Utrecht or on the website <a href="www.emadlangeni.gov.za">www.emadlangeni.gov.za</a>. Completed forms must be returned to the following address before the 30<sup>th</sup> of March 2023:

The Municipal Manager Emadlangeni Local Municipality P.O Box 11 Utrecht 2980

For enquiries, please contact Mrs Ntobeko Nene by emailing nenen@emadlangeni.gov.za or telephone on 034 331 3041.

Mrs GN Mavundla Municipal Manager

#### Provincial Notices • Provinsiale Kennisgewings

#### **PROVINCIAL NOTICE 426 OF 2023**



1.



#### KWAZULU-NATAL GAMING AND BETTING BOARD

NOTICE OF APPLICATIONS RECEIVED FOR AMENDMENT OF LICENCE CONDITIONS IN TERMS OF SECTION 30 (A) (2) READ WITH SECTION 30 (A) (4 & 5).

In terms of Section 30 (A) (2) of the KZN Gaming and Betting Act No. 08 of 2010 as amended, read with read with Section 30 (A) (4&5) of the KZN Gaming and Betting Act No. 08 of 2010 as amended), notice is hereby given of applications in terms of Section 30 (A) (2) of the Act aforesaid for Consent to Amend Licence Conditions in the Bingo Licensee received from the applicants mentioned below:

	APPLICANT	CURRENT LICENCE CONDITION	PROPOSED LICENCE CONDITION
1.	Galaxy Bingo Amanzimtoti (Pty) Ltd: Shop S23, Galleria Shopping Centre, Cnr Moss Kolnik & Arbour Roads, Umbongintwini, Amanzimtoti,	SCHEDULE E   5. JOB CREATION  (a) The licence holder shall ensure at all times a minimum of sixty employees are employed on permanent contracts of employment.	SCHEDULE E   5. JOB CREATION  (a) The licence holder shall ensure that a minimum of <b>fifty</b> employees are employed on permanent contracts of employment.
2.	Galaxy Bingo Gateway (Pty) Ltd: Shop F005 and G009, Gateway Theatre of Shopping, 1 Palm Boulevard, Umhlanga Ridge, Umhlanga	SCHEDULE E   5. JOB CREATION  a) The licence holder shall on or before 31 March 2021, ensure that a minimum of sixty employees are employed on permanent contracts of employment.	SCHEDULE E   5. JOB CREATION  (a) The licence holder shall ensure that a minimum of <b>forty</b> employees are employed on permanent contracts of employment.
3.	Galaxy Bingo Midlands (Pty) Ltd: Shop 28, Liberty Midlands Mall, 50 Sanctuary Road, Woodlands, Pietermaritzburg	SCHEDULE E   5. JOB CREATION  (a) The licence holder shall ensure that, on a date to be determined by the Board prior to certification of the bingo hall, a minimum of sixty employees are employed on permanent contracts of employment.	SCHEDULE E   5. JOB CREATION  (a) The licence holder shall ensure that a minimum of forty employees are employed on permanent contracts of employment.
4.	Galaxy Bingo South Coast (Pty) Ltd: Shop 00B, South Coast Mall, Old Izotsha Road, Shelly Beach	SCHEDULE E   5. JOB CREATION  (a) The licence holder shall at all times ensure that a minimum of sixty employees are employed on permanent contracts of employment.	SCHEDULE E   5. JOB CREATION (a) The licence holder shall ensure that a minimum of <b>forty-five</b> employees are employed on permanent contracts of employment.

#### Public inspection of application

The above-mentioned applications will, subject to any ruling by the Board to the contrary in accordance with the provisions of section 30 of the KwaZulu-Natal Gaming and Betting Act, 2010 (Act No. 08 of 2010), be open for public inspection at the offices of the Board at the address mentioned below for the period from 23 February 2023 to 16 March 2023.

The KZN Gaming & Betting Board Redlands Estate 1 George MacFarlane Wembley Pietermaritzburg

#### Invitation to lodge representations

Interested persons are hereby invited to lodge any representations in respect of applications by no later than 16:00 on 16 March 2023. Representations should be in writing and must contain at least the following information:

- The name of the applicant to whom the representations relate
- (b)
- The ground(s) on which representations are made.
  The name, address and telephone number of the person submitting the representations. (c) (d)
- An indication as to whether the person making the representations wishes to make oral representations when the Board hears the application.

Any representations that do not contain all the information referred to in paragraph 3 above, will be deemed not to have been lodged with the Board and will not be considered by the Board. Representations should be addressed to:

The Chief Executive Officer, KwaZulu-Natal Gaming and Betting Board, Private Bag X9102, PIETERMARITZBURG, By Post:

The Chief Executive Officer, The KZN Gaming & Betting Board, Redlands Estate, 1 George MacFarlane, Hand delivered:

Wembley, PIETERMARITZBURG



# 2. NOTICE OF FINAL AWARDS OF BOOKMAKING RIGHTS IN TERMS OF THE KWAZULU-NATAL GAMING AND BETTING ACT, 2010 (ACT NO 8 OF 2010), AS AMENDED

Pursuant to the Request For Applications (RFA): Bookmaking Rights that was published on 12 April 2021 and the subsequent notices of the Board's intention to award which were published on Tuesday: 13 December 2022, notice is hereby given in terms of the KwaZulu-Natal Gaming and Betting Act, 2010 (Act No. 8 of 2010), as amended, of the KwaZulu-Natal Gaming and Betting Board's final awards of the rights to apply for bookmaker licences to the below mentioned persons/entities:

No	NAME OF BIDDER	DISTRICT	AREA
1	Jaybex (Pty) Ltd	Ethekwini	Umlazi
2	Kuhle (Pty) Ltd	Ethekwini	Ethekwini CBD
3	Bit Bet (Pty) Ltd	Ethekwini	Inanda
4	Bet On It (Pty) Ltd	Ethekwini	Ntuzuma
5	Bet To Win (Pty) Ltd	uMgungundlovu	Edendale
6	Unicorn Protection (Pty) Ltd	uMgungundlovu	Pietermaritzburg CBD
7	Woods Racing and Gaming (Pty) Ltd	iLembe	Mandeni
8	Diamond Bets (Pty) Ltd	King Cetshwayo (Uthungulu)	Gingindlovu
9	Sawela Solutions (Pty) Ltd	King Cetshwayo (Uthungulu)	KwaMthethwa
10	LS Gaming (Pty) Ltd	King Cetshwayo (Uthungulu)	Empangeni Town
11	Raincloud Intelligent Solutions (Pty) Ltd	King Cetshwayo (Uthungulu)	Ngwelezane Township
12	Fooze Universe (Pty) Ltd	Ugu	Margate
13	Lucky Bets Sportsbook (Pty) Ltd	Amajuba	Newcastle
14	Dlalanathi Gaming (Pty) Ltd	Harry Gwala (Sisonke)	Kokstad
15	Alpana Enterprise (Pty) Ltd	Uthukela	Estcourt

The above-mentioned awardees to take note of the following as outlined in the Request for Applications (RFA): -

#### 10. APPLICATION FORMAT

- 10.1 Applications for Bookmaker's Licences should be submitted in the following format –
- 10.1.1 The successful Bidder desiring to obtain a Bookmaker's Licence is required to apply in accordance with the Act and through the GROP portal.
- 10.1.2 Immediately after automated submission of the application through the above-mentioned portal, the applicant must submit the following –
- 10.1.2.1 One (1) original bound copy of the entire application and attachments.

- 10.1.2.2 One (1) loose leaf copy of the application for public inspection with a request for exclusion of confidential information (where desired); An applicant may in the application concerned identify any document or information included in the application which in the opinion of the applicant is confidential or should for any reason not be disclosed to the public and show cause why the Board should determine that such document or information should not be open to public inspection
- 10.1.3 The applicant for a bookmaker licence shall submit, a list of potential sites / premises, stating the District Municipality in which they intend to operate the bookmaker business(s).
- 10.1.4 These proposed premises will remain potential premises until they are found suitable for the proposed bookmaking business operation, and approved by the Board.
- 10.1.5 The applicant shall make provision for an infrastructure to link to the allocated premises to ensure that the number of licensed premises are operational at all times.
- 10.1.6 Once a bookmaker licence is granted, the licensee shall be required to enter into an agreement with the owner of the premises where the booking business is to be conducted.
- 10.1.7 The application for a Bookmaker's Licence shall, at a minimum, include full details regarding the following matters: -
- 10.1.7.1 Intended geographic location and spread of the potential sites / premises per District Municipality, including commitment to ensure that these will be established at suitable sites not within close proximity to other gambling outlets, schools, churches and other places of worship or educational institutions.
- 10.1.7.2 An artist impression of the design and layout of the potential sites / premises, including the placerment of terminals, entertainment and other activities.
- 10.1.7.3 The legal right to the premises, including copies of contracts or lease agreements and the owner's consent (if applicable).
- 10.1.7.4 A proposed floor plan

#### 12.8 Transformation Objectives

- 12.8.1 The Licensee shall ensure that it operates in a manner which enhances the transformation objectives set out in the original invitation. The Licensee may not enter into commercial arrangements which undermine these objectives.
- 12.8.2 In the event that the licensee enters into a management agreement for the running of the Bookmaking business through an entity that does not reflect the minimum B-BBEE profile as set out in the original invitation to tender, the Board will not consider the bid, or may revoke a Bookmaker's Licence already granted, as the case may be.

#### 12.9 False information and incomplete applications: -

12.9.1 The Board reserves the right to refuse an application that contains false information or information that is incomplete.

#### 12.10. Commencement of operations

12.10.1 Successful applicants shall commence business activities authorised by the Bookmaker's Licence within a period of twenty-four (24) months from the date of issue of the Licence failing which the Licence shall lapse.

#### 12.11 Performance guarantee

- 12.11.1 Successful applicants may be required to supply the Board with a performance guarantee to ensure compliance with bid undertakings.
- 12.12 License fees and guarantee for gambling debts and taxes
- 12.12.1 A Bookmaker's Licence will be issued upon full payment of the prescribed fees or deferment of such payment as may be authorised by the Board and provision of a suitable guarantee for gambling debts and taxes.

#### 15. APPLICATION AND LICENSING PROCESS

#### 15.1 PROCESS

- 15.1.1 The licensing of bookmakers will be dealt with through a process consisting of the following steps:
- 15.1.1.1 Application for a Bookmaker's Licence.
- 15.1.1.2 Publication of the application for a Bookmaker's Licence inviting comments or representations.
- 15.1.1.3 Public inspection and objection period.
- 15.1.1.4 Investigation of the Application and site visits.

- 15.1.1.5 Public Hearings.
- 15.1.1.6 Decision making on licence application and issuing of licences

#### 15.5 INVESTIGATION FEES

#### 15.5.1 General Principle

- 15.5.1.1 In terms of section 73 of the Act any person who applies to the Board for a licence, for the amendment, substitution or rescission of a condition attached to a licence, for the transfer of a licence or for the removal of his or her business from the premises specified in the licence to other premises, must pay to the Board –
- 15.5.1.1.1 The application fee prescribed in Schedule 2; and
- 15.5.1.1.2 All direct expenses incurred by the Board in respect of any investigations undertaken by it in terms of sections 35 and 37: Provided that the Board may require an applicant to lodge with it such security, as it may determine, before conducting any investigation contemplated in the said sections.
- 15.5.1.2 Should it be deemed necessary, the Board may require an investigation fee, before proceeding with the investigation of an applicant. In such cases the applicant may request the Board to provide a budget/breakdown of the anticipated additional costs to be incurred.
- 15.5.1.3 After the conclusion of the investigation, usually at the time that the Board takes final action on the application, an invoice will be issued for the actual investigation expenses incurred. This invoice is setoff against the above-mentioned investigation deposit and any shortfall must immediately be paid by the applicant. Any portion of an investigation deposit or deposits, in excess of the investigation expenses incurred, will be refunded to the applicant.

#### **GENERAL**

#### 16.11 APPEALS/REVIEWS

- 16.11.1 Any person who is aggrieved by the decision of Board in not awarding or refusing to award a Bookmaking right has a right to lodge an appeal or review against the decision of the Board.
- 16.11.2 The appeal or review contemplated in this RFP must lodged within fifteen (15) working days from the date of publication of a notice of final award by serving Notice of Appeal or Review with the Chief Executive Officer and the successful bidder in the Bookmaking right in relation to which the decision of the Board is sought to be appealed or reviewed. The Notice of Appeal or Review must, at a minimum, set out the following particulars:
- 16.11.2.1 The full names and contact particulars of appellant.
- 16.11.2.2 The bookmaking right and the district in relations to which the appeal or review is lodged.
- 16.11.2.3 The full names and contact particulars of the person to whom the Bookmaking right was awarded.
- 16.11.2.3 The grounds upon which the appeal or review is founded; and
- 16.11.2.4 The nature of the relief sought.

Appeals / Reviews must be lodged before or on 03 March 2023 at 16h00 and may be directed to The Office of the Chief Executive Officer, Attention: Mrs Thandeka Sithole. Email address: sitholet@kzngbb.org.za

#### **PROVINSIALE KENNISGEWING 426 VAN 2023**



#### KWAZULU-NATAL DOBBELARY EN WEDDERY RAAD

#### 1. AANSOEKE OM WYSIGING VAN LISENSIEVOORWAARDES INGEVOLGE ARTIKEL 30 (A) (2) GELEES SAAM MET ARTIKEL 30 (A) (4 & 5).

In terme artikel 30 (A) (2) van die KZN Wet op Dobbelary en Weddery nr. 08 van 2010 soos gewysig, saamgelees met artikel 30 (A) (4 en 5) van die KZN Wet op Dobbelary en Weddery No. 08 van 2010 soos gewysig), word hiermee kennis gegee van aansoeke in terme van Artikel 30 (A) (2) van die Wet hierbo om toestemming vir die wysiging van die lisensievoorwaardes van die roete-operateurslisensie en bingo-lisensies wat van die volgende aansoekers ontvang is:

APPLIKAANT	HUIDIGE LISENSIEVOORWAARDE	VOORGESTELDE VOORWAARDE	
Galaxy Bingo Amanzimtoti (Pty) Ltd: Shop S23, Galleria Shopping Centre, Cnr Moss Kolnik & Arbour Roads, Umbongintwini, Amanzimtoti,	SCHEDULE E   5. JOB CREATION  (a) The licence holder shall ensure at all times a minimum of sixty employees are employed on permanent contracts of employment.	SCHEDULE E   5. JOB CREATION  (a) The licence holder shall ensure that a minimum of <b>fifty</b> employees are employed on permanent contracts of employment.	
Galaxy Bingo Gateway (Pty) Ltd:     Shop F005 and G009, Gateway     Theatre of Shopping, 1 Palm     Boulevard, Umhlanga Ridge,     Umhlanga	SCHEDULE E   5. JOB CREATION  (a) The licence holder shall on or before 31 March 2021, ensure that a minimum of sixty employees are employed on permanent contracts of employment.	SCHEDULE E   5. JOB CREATION  (a) The licence holder shall ensure that a minimum of <b>forty</b> employees are employed on permanent contracts of employment.	
Galaxy Bingo Midlands (Pty) Ltd:     Shop 28, Liberty Midlands Mall, 50     Sanctuary Road, Woodlands,     Pietermaritzburg	SCHEDULE E   5. JOB CREATION  (a) The licence holder shall ensure that, on a date to be determined by the Board prior to certification of the bingo hall, a minimum of sixty employees are employed on permanent contracts of employment.	SCHEDULE E   5. JOB CREATION  (a) The licence holder shall ensure that a minimum of forty employees are employed on permanent contracts of employment.	
Galaxy Bingo South Coast (Pty) Ltd: Shop 00B, South Coast Mall, Old Izotsha Road, Shelly Beach	SCHEDULE E   5. JOB CREATION  (a) The licence holder shall at all times ensure that a minimum of sixty employees are employed on permanent contracts of employment.	SCHEDULE E   5. JOB CREATION (a) The licence holder shall ensure that a minimum of <b>forty-five</b> employees are employed on permanent contracts of employment.	

#### 2. Openbare inspeksie van aansoeks

Die aansoekes lê, behoudens enige teenstrydige reëling deur die raad in ooreenstemming met die bepalings van artikel **thirty** van die KwaZulu-Natal Dobbelary en Weddery Wet, 2010 (Wet No. 08 van 2010), vir openbare inspeksie ter insae by die kantoor van die Raad by die ondergemelde adres vir die tydperk van 23 Februarie 2023 tot 16 Maart 2023.

KwaZulu-Natal Dobbelary en Weddery Raad Redlands Estate 1 George MacFarlane Wembley Pietermaritzburg

#### 3. Uitnodiging om vertoë te rig

Belanghebbende persone word hierby uitgenooi om enige vertoë ten opsigte van die aansoekers te rig teen nie later as 16:00 op 16 Maart 2023. Vertoë moet skriftelik geskied en moet minstens die volgende inligting bevat:

- Die name van die aansoeker waarop die vertoë betrekking het.
- (b) (c) (d)
- Die grond(e) waarop die vertoë berus. Die naam, adres en telefoonnommer van die persoon wat die vertoë rig en
- 'n Aanduiding of die persoon wat die vertoë rig ook mondelikse vertoë wil rig, aldan nie, wanneer die raad die aansoek

Enige vertoë wat nie al die besonderhede bevat wat in paragraaf 3 vermeld word nie, sal geag word nie by die raad ingedien te wees nie en sal nie deur die raad oorweeg word nie.

Vertoë moet gerig word aan:

Per Pos:

Die Hoof- Uitvoerende Beampte KwaZulu-Natal Dobbelary en Weddery Raad Private sak 9102 Pietermaritzburg

3200

handaftlewerings:

Die Hoof- Uitvoerende Beampte KZN Gaming & Betting Board Redlands Estate 1 George MacFarlane Wembley Pietermaritzburg



#### IBHODI YEZOKUGEMBULA YAKWAZULU-NATALI

# 1. ISAZISO NGESICELO ESAMUKELIWEZOKUCHITSHIYELWA KWEZIMVUME ZELAYISENSI NGOKWESIGABA 30 (A) (2) ESIFUNDWE NESIGABA 30 (A) (4 & 5).

Izicelo Zokuchitshiyelwa Kwezimvume Zelayisensi ngokwesigaba 30 (A) (2) esifundwe nesigaba 30 (A) (4 & 5). Ngokuya ngeSigaba 30 (A) (2) soMthetho Wezokugembula nokuBheja KwaZulu-Natal uNombolo 08 ka-2010 njengoba uchitshiyelwe, wafundwa ufundwe neSigaba 30 (A) (4 & 5) soMthetho Wezemidlalo Wokubheja kanye Nokubheja KwaZulu - Natal Nombolo 08 ka-2010 njengoba kuchitshiyelwe), kunikezwa isaziso ngokwesicelo ngeSigaba 30 (A) (2) soMthetho esishiwo Imvume Yokuchibiyela Izimo Zamalayisense kuLayisensi Yomqhubi Wemigwaqo Namalayisense weBingo atholwe kubafakizicelo abachazwe ngezansi:

AB	AFAKI BEZICELO	IMIBANDELA YELAYISENSI	IMIBANDELA YELAYISENSI EHLONGOZWAYO	
1.	Galaxy Bingo Amanzimtoti (Pty) Ltd: Shop S23, Galleria Shopping Centre, Cnr Moss Kolnik & Arbour Roads, Umbongintwini, Amanzimtoti,	(a) The licence holder shall ensure	SCHEDULE E   5. JOB CREATION  (b) The licence holder shall ensure that a minimum of <b>fifty</b> employees are employed on permanent contracts of employment.	
2.	Galaxy Bingo Gateway (Pty) Ltd: Shop F005 and G009, Gateway Theatre of Shopping, 1 Palm Boulevard, Umhlanga Ridge, Umhlanga	a) The licence holder shall on or	SCHEDULE E   5. JOB CREATION  (a) The licence holder shall ensure that a minimum of forty employees are employed on permanent contracts of employment.	
3.	Galaxy Bingo Midlands (Pty) Ltd: Shop 28, Liberty Midlands Mall, 50 Sanctuary Road, Woodlands, Pietermaritzburg	that, on a date to be determined by the Board prior to certification of the bingo hall, a minimum of sixty employees are employed on permanent contracts of employment.	SCHEDULE E   5. JOB CREATION  (a) The licence holder shall ensure that a minimum of forty employees are employed on permanent contracts of employment.	
4.	Galaxy Bingo South Coast (Pty) Ltd: Shop 00B, South Coast Mall, Old Izotsha Road, Shelly Beach	SCHEDULE E   5. JOB CREATION  (a) The licence holder shall at all times ensure that a minimum of sixty employees are employed on permanent contracts of employment.	SCHEDULE E   5. JOB CREATION (a) The licence holder shall ensure that a minimum of forty-five employees are employed on permanent contracts of employment.	

#### Ukuhlolwa kwezicelo ngumphakathi

Lesi zicelo ezibalulwe ngenhla, kuye ngokuhambisana nanoma yisiphi isinqumo seBhodi esiphikisayo ngokwezinhlinzeko zesigaba thirty soMthetho wezokuGembula waKwaZulu-Natali ka2010 (uMthetho No. 08 ka 2010), izicelo zizokwazi ukubonwa ngumphakathi emahhovisi eBhodi kuleli kheli elibhalwe ngezansi esikhathini esisukela kumhla zingu 23 kuNhlolanja 2023 kuya zingu 16 kuNdasa 2023 kuya zingu 17023 kuya zingu 1802 kuNdasa 2023 kuya zingu 1802 kuya zingu 1802 kuNdasa 2023 kuya zingu 1802 kuNdasa 2023 kuya zingu 1802 kuya zingu 1802 kuNdasa 2023 kuya zingu 1802 kuya zingu 180

#### The KZN Gaming & Betting Board

Redlands Estate
1 George MacFarlane
Wembley
Pietermaritzburg

#### Isimemo sokwenza izethulo

Abantu abanentshisekelo bayamenywa ukuba benze izethulo lungakadluli mhla zinga **16 kuNdasa 2023** ngaphambi **kwehora lesine ntambama**. Izethulo kufanele zibhalwe futhi zibe nalemininingwane elandelayo:

- (a) Igama lomfakisicelo izethulo eziqondene naye.
- (b) Izizathu izethulo ezenziwa ngaphansi kwazo;
- (c) Igama, ikheli kanye nenombolo yocingo yomuntu oletha izethulo; kanye.
- (d) Nokubalula ukuthi umuntu owenza izethulo ufisa ukwenza izethulo ngomlomo uma iBhodi isilalela isicelo.

Noma iziphi izethulo ezingaluqukethe lonke lolu lwazi olubalulwe endimeni 3 ngenhla zizothathwa ngokuthi azikaze zethulwe kwiBhodi futhi iBhodi angeke izicubungule.

#### Izethulo kufanele zithunyelwe ku:

Ngeposi: The Chief Executive Officer, KwaZulu-Natal Gaming and Betting Board, Private Bag X9102, PIETERMARITZBURG,

3200

Ngesandla: The Chief Executive Officer, The KZN Gaming & Betting Board, Redlands Estate, 1 George MacFarlane,

Wembley, PIETERMARITZBURG

#### **PROVINCIAL NOTICE 427 OF 2023**

#### DEPARTMENT OF TRANSPORT

# NATIONAL ROAD TRAFFIC ACT, 1996 (ACT NO. 93 OF 1996): APPOINTMENT OF A NEW REGISTERING AUTHORITY

The Member of KwaZulu-Natal Executive Council for Transport has, in terms of section 3(1) of the National Road Traffic Act, 1996 (Act No. 93 of 1996), declared the following Municipality as a KwaZulu-Natal Registering Authority with effect from the date of publication of this notice.

Msinga Traffic Department R33 Main Road Tugela Ferry 3010

# PROVINSIALE KENNISGEWING 427 VAN 2023 DEPARTEMENT VAN VERVOER

# NASIONALE PADVERKEERSWET, 1996 (WET NO. 93 VAN 1996): AANSTELLING VAN NUWE REGISTRASIE-OWERHEID

Die Lid van die KwaZulu-Natal Uitvoerende Raad verantwoordelik vir Vervoer het, ingevolge artikel 3(1) van die Nasional Padverkeerswet, 1996 (Wet No. 93 van 1996), die volgende kantoor as 'n KwaZulu-Natal Registrasie Owerheid verklaar, met ingang van die datum van publikasie van heirdie kennisgewing.

Msinga Traffic Department R33 Main Road Tugela Ferry 3010

#### **UMNYANGO WEZOKUTHUTHA**

# UMTHETHO WOKUHAMBA KWEZIMOTO EMGWAQENI KAZWELONKE,1996 (UMTHETHO NO. 93 KA 1996) UKUQOKWA KWESIKHUNGO ESISHA SOKUBHALISA IZIMOTO

UNgqongqoshe wezokuThutha waKwaZulu-Natali, ngokwesigaba 3(1) soMthetho wokuHamba kweziMoto eMgwaqeni kaZwelonke, 1996 (uMthetho No. 93 ka 1996), umemezela uMasipala olandelalyo njengesikhungo sokubhalisa iziMoto KwaZulu-Natal kusukela ngosuku okuyoshicilelwa ngalo lesi saziso.

Msinga Traffic Department R33 Main Road Tugela Ferry 3010

#### **PROVINCIAL NOTICE 428 OF 2023**



**GAZETTE** 

LGKZNG43-2023-JAN

**REGION: ALL** 

1) Application Number: APP0121646

Applicant: MS MAHAYE 3)

ID NO. 5603215507084

Association: NKANDLA TAXI OWNERS ASSOCIATION

Existing Licence Holder: NOT APPLICABLE 5)

**ID NO.** NOT APPLICABLE

Type of application: ADD AUTHORISATIONS/ROUTES 7)

Vehicle Type: MINIBUS 9)

12.1

11) Region: KING CETSHWAYO 2) Gazette Number: LGKZNG43-2023-JAN

4) Applicant Address: PO BOX 431 NKANDLA

3855

**Existing Licence Holder Address:** 6)

NOT APPLICABLE

Operating Licence Number: LGKZN0703001486 8)

1 X 15 (SEATED) + 0 (STANDING) 10)

2207EP1205GJ10053516 - NKANDLA TO JOHANNESBURG:
FROM APPROVED TAXI RANK AT NKANDLA, INTO P50/3, INTO R34, PASS NQUTHU, UTRECHT, INTO N22, PASS VOLKRUST, STANDERTON, BULTO,
TURN RIGHT INTO N3 AND PROCEED TO JOHANNESBURG, INTO TURN LEFT TO M2 MAIN ROAD AND TURN LEFT TO HARROW ROAD AND THEN TURN
LEFT ANDERSON ROAD THEN TURN RIGHT INTO TROY STREET. PROCEED STRAIGHT TO PARK CITY TAXI RANK DIRECT AND RETURN ALONG WITH
M2 ROAD TURN TO RISSIK STREET THEN STRAIGHT AND TURN RIGHT TO DEVILIERS STREET STRAIGHT TO PARK CITY TAXI RANK DIRECT AND



LGKZNG43-2023-JAN

**REGION: ALL** 

Gazette Number: LGKZNG43-2023-JAN

Operating Licence Number: LGKZN0203000509

**Existing Licence Holder Address:** 

1 X 15 (SEATED) + 0 (STANDING)

Applicant Address:

NOT APPLICABLE

O BOX 82

MOOI RIVER

Application Number: APP0137574 1)

3) Applicant: KB NENE ID NO. 5409285643084

Association: GREYTOWN TAXI ASSOCIATION

Existing Licence Holder: NOT APPLICABLE 5)

**ID NO.** NOT APPLICABLE

Type of application: ADD AUTHORISATIONS/ROUTES 7)

9) Vehicle Type: MINIBUS

Region: UMGUNGUNDLOVU 11)

12.1 21006S21004R10054506 - GREYTOWN TO DURBAN

> FROM TAXI RANK IN GREYTOWN, PROCEED ALONG R33, TURN LEFT M20 PIETERMARITZBURG, TURN LEFT TO M13A TO PINETOWN, JOIN CITY M.31, JUMP THE ROBOT, OFFLOADING PASSENGERS, CONTINUE, TURN RIGHT TO LEOPOLD STREET, TURN LEFT M.13, JOIN N3, PROCEED ALONG TO ALICE RANK NO.22, OFFLOADING AND LOADING PASSENGERS, TURN RIGHT ALICE STREET, TURN RIGHT AGAIN TO JOIN N3 TO GREYTOWN, SERGEANT STREET RANK.

2)

4)

6)

8)

10)

12.2 2202C72202C700054532 - GREYTOWN TO POMEROY

> FROM TAXI RANK IN GREYTOWN, BELL STREET, TURN RIGHT AND R74, TURN LEFT ON R33, ALONG TO R33, PASS TUGELA FERRY, OFFLOADING ONLY, PROCEED ALONG R33 TO POMEROY, OFFLOADING AND LOADING AND RETURN WITH SAME ROUTE TO GREYTOWN TAXI RANK, SERGEANT STREET

12.3 2202C71205GJ10054530 - GREYTOWN TO JOHANNESBURG

FROM TAXI RANK IN GREYTOWN, BELL STREET, TURN LEFT TO DURBAN STREET, PROCEED ALONG TO R74, CONTINUE TO MUDEN P12-1, ALONG TO WEENEN R12-2, ALONG TO COLENSO 12-3, CONTINUE ALONG TO JOIN R103, ALONG R103, JOIN N3, CONTINUE ALONG N3, JOIN M2, TURN RIGHT TO BREE STREET, ALONG TO KING GEORGE TAXI RANK NO.25B, KING GEORGE STREET, JOHANNESBURG, OFFLOADING AND LOADING PASSENGERS, RETURN WITH SAME ROUTE

ALTERNATIVE ROUTE

ALTERNATIVE ROUTE
FROM TAXI RANK IN GREYTOWN, BELL STREET TURN RIGHT TO DURBAN ON R74 PROCEED ALONG TO TURN LEFT TO R33 CONTINUE ALONG
POMEROY, DUNDEE PROCEED ALONG TO JOIN R26 NEWCASTLE ALONG TO R26 PASSED STANDERTON AND HEILBURG ALONG TO R26 AND JOIN N3
AND CONTINUE TO JOIN M2 AND TURN RIGHT TO BREE STREET ALONG TO KING GEORGE STREET, JOHANNESBURG, OFFLOADING AND LOADING
PASSENGERS RETURN WITH THE SAME R
FROM TAXI RANK IN GREYTOWN, PROCEED ALONG SERGEANT STREET, TURN LEFT TO SHEPSTONE STREET, ALONG THE ROUTE, TO JOIN R33,
ALONG TRAVELING TO R33 AND TURN RIGHT TO PHAZIWE WITH R33, OFFLOADING AND LOADING, RETURN TO SARGEANT STREET TAXI RANK TO
GREYTOWN WITH SAME ROUTE

FROM TAXI RANK IN GREYTOWN, BELL STREET, TURN RIGHT INTO DURBAN STREET, PROCEED ALONG TO R74, PASS WELGEGIND, TURN RIGHT TO D77, CONTINUE TO ENTEMBISWENI, OFFLOADING AND LOADING, RETURN TO GREYTOWN TAXI RANK WITH SAME ROUTE

12.4 2202C722027Q10054527 - GREYTOWN TO STANGER

FROM TAXI RANK IN GREYTOWN, BELL STREET, TURN RIGHT INTO DURBAN STREET, PROCEED ALONG TO R74, DIRECT TO STANGER, OFFLOADING AND LOADING PASSENGERS IN STANGER TAXI RANK, RETURN TO GREYTOWN TAXI RANK, WITH SAME ROUTE

12.5 2202C72207KA00054525 - GREYTOWN TO KRANSKOP

FROM TAXI RANK IN GREYTOWN, BELL STREET, TURN RIGHT INTO DURBAN STREET, PROCEED ALONG TO R74, PASS AHRENS, OFFLOADING AND LOADING PASSENGERS, CONTINUE ALONG WITH R74, TURN LEFT AGAIN TO KRANSKOP TAXI RANK, OFFLOADING AND LOADING PASSENGERS, RETURN WITH THE SAME ROUTE TO SERGEANT STREET TAXI RANK

12.6 2202C72202C700054521 - APPROVED TAXI RANK IN GREYTOWN TO APPROVED TAXI RANK IN DALTON

DESCRIPTION: FROM TAXI RANK IN GREYTOWN, PROCEED ALONG SARGEANT STREET, TURN LEFT INTO SHEPSTONE STREET, PROCEED ALONG THE ROUTE, JOIN R33, PASS SEVEN OAKS, ALONG R33, TURN LEFT INTO DALTON 63, JOIN R614, TURN RIGHT TO R614 TO DALTON TAXI RANK, OFFLOADING AND LOADING PASSENGERS, RETURN TO R614 TO NEW HANOVER, OFFLOADING PASSENGERS ONLY, RETURN TO R33 TO GREYTOWN, SADDERANT STREET TAXI RANK SARGEANT STREET TAXI RANK

12.7 2202C722068T10054519 - GREYTOWN TO PIETERMARITZBURG APPROVED TAXI RANK IN GREYTOWN TO APPROVED TAXI RANK IN PIETERMARITZBURG.

DESCRIPTION: PROCEED ALONG SARGEANT STREET, TURN LEFT TO SHEPSTONE STRET, PROCEED ALONG THE ROUTE TO JOIN R33, PASS SEVEN OAKS, LOADING AND OFFLOADING PASSENGERS ONLY, CONTINUE TO MPOLWENI, OFFLOADING ONLY, CONTINUE ALONG THE R33 TO PIETERMARITZBURG, JOIN CHURCH STREET TO MARKET SQUARE, OFFLOADING PASSENGERS, RETURN TO MASUKWANA TAXI RANK, DORPSPRUIT K.P. C0033, LOADING OF PASSENGERS, RETURN ALONG THE SAME ROUTE, OFFLOADING PASSENGERS TO GREYTOWN, SARGEANT STREET TAXI



LGKZNG43-2023-JAN

**REGION: ALL** 

3) Applicant: NS ZAKVE (ID NO. 5905 PT5333084 Association: GREYTOWN TAXI ASSOCIATION 2500 (GREYTOWN 2505 PT5333084 Association: GREYTOWN AND AUTO-PLICABLE (ID NO. NOT APPLICABLE (ID N	1)	Application Number: APP0138134	2)	Gazette Number: LGKZNG43-2023-JAN
5) Existing Licence Holder: NOT APPLICABLE 9) Existing Licence Holder Address: NOT APPLICABLE 7) Type of application: ADD AUTHORISATIONS/ROUTES 8) Operating Licence Number: LGKZN0203000499 9) Vehicle Type: MINIBUS 10) 1 X 15 (SEATED) + 0 (STANDING) 11) Region: UMGUNGUNDLOVU 12.1 2202022020700054835 - GREYTOWN TO WEENEN FROM TAXI RANK IN GREYTOWN, BELL STEETS, TURN IN EST INTO DURBAN STREET, PROCEED ALONG TO R74, PASS MUDEN, CONTINUE R74 TO DURBAN STREET, PROCEED ALONG TO R74, PASS MUDEN, CONTINUE R74 TO DURBAN STREET, PROCEED ALONG TO R74, PASS MUDEN, CONTINUE R74 TO DURBAN STREET, PROCEED ALONG TO R74, PASS MUDEN, CONTINUE R74 TO DURBAN STREET, PROCEED ALONG TO R74, PASS MUDEN, CONTINUE R74 TO DURBAN STREET, PROCEED ALONG TO R74, PASS MUDEN, CONTINUE R74 TO DURBAN STREET, PROCEED ALONG TO R74, PASS MUDEN, CONTINUE R74 TO DURBAN STREET, CREYTOWN TAXI RANK WITH SAME ROUTE 12.2 2020C722007T00054835 - GREYTOWN TO ESHOWE FROM TAXI RANK IN GREYTOWN, BELL STREET, TURN RIGHT AND R74, TURN LEFT ON R83, ALONG TO R83, PASS TUGELA FERRY, OFFICADING MONEY, PROCEED ALONG TO STAND FROM THE SAME ROUTE. 12.3 2020C722007T01004839 - GREYTOWN TO ESHOWE FROM TAXI RANK IN GREYTOWN, BELL STREET, TURN RIGHT TO DURBAN STREET, PROCEED ALONG TO R74, CONTINUE TO R74, PASS MUDEN, CONTINUE TO R74, PA	3)	ID NO. 5909175333084	4)	P O BOX 138
9) Vehicle Type: MINISUS 10) 1 X 15 (SEATED) + 0 (STANDING) 11) Region: UMGUNDLOVU 12 12 1202072202700094582 - GREYTOWN TO WEENEN 15 16 17 18 18 19 18 19 18 19 18 18 18 18 18 19 18 18 18 19 18 19 18 18 18 18 18 18 18 18 18 18 18 18 18	5)		6)	Existing Licence Holder Address:
12.1 PROJOCT UMGUNGUNDLOVU  12.1 22002722002700054282 - GREYTOWN TO WEENEN FROM TAXI RANK IN GREYTOWN, BELL STREET, TURN LEFT INTO DURBAN STREET, PROCEED ALONG TO R74, PASS MUDEN, CONTINUE R74 TO WEENEN TAXI RANK IN GREYTOWN, BELL STREET, TURN LEFT INTO DURBAN STREET, PROCEED ALONG TO R32, PASS TUGELA FERRY, OFFLODING ONLY, PROCEED ALONG R35 TO POMERGY OF PELOADING AND LOADING AND LOADING AND RETURN TO SARGEANT STREET, GREYTOWN TAXI RANK WITH SAME ROUTE FROM TAXI RANK IN GREYTOWN, BELL STREET. TURN RIGHT AND R74, TURN LEFT ON R33, ALONG TO R32, PASS TUGELA FERRY, OFFLODING ONLY, PROCEED ALONG R35 TO POMERGY OF PELOADING AND LOADING AND RETURN WITH SAME ROUTE TO GREYTOWN TAXI RANK SERGEANT STREET  12.3 2002072207110054295 - GREYTOWN TO ESHOWE FROM TAXI RANK IN GREYTOWN, BELL STREET. TURN LEFT INTO DURBAN STREET, PROCEED ALONG TO R74, CONTINUE TO R74, PASS MAPHUMULO, ALONG R97 TO SERMY TAXI RANK AND RETURN TO GREYTOWN TAXI RANK ALONG THE SAME ROUTE.  12.4 20020722002700094529 - GREYTOWN TO MATINATIOLD. FROM TAXI RANK IN GREYTOWN BELL STREET, TURN RIGHT TO DURBAN STREET, PROCEED ALONG TO R74, CONTINUE TO R74, PASS MAPHUMULO, ALONG R97 TO SERVICE AND	7)	Type of application: ADD AUTHORISATIONS/ROUTES	8)	Operating Licence Number: LGKZN0203000499
12.1 2202C72202C700054S26 - GREYTOWN TO WEENEN FROM TAXI RANK IN GREYTOWN, BELL STREET, TURN LEFT INTO DURBAN STREET, PROCEED ALONG TO R74, PASS MUDEN, CONTINUE R74 TO WEENEN TAXI RANK, OFFICADING AND LOADING PASSENGERS, RETURN TO SARGEANT STREET, GREYTOWN TAXI RANK WITH SAME ROUTE 2202C72202C700054S26 - GREYTOWN TO POMEROV FROM TAXI RANK IN GREYTOWN, BELL STREET, TURN RIGHT AND R74, TURN LEFT ON R33, ALONG TO R33, PASS TUGLIA FERRY, OFFICADING ONLY, PROCEED ALONG R35 TO POMEROY, OFFICADING AND LOADING AND RETURN WITH SAME ROUTE TO GREYTOWN TAXI RANK, SERGEANT STREET 12.3 2202C72207110064S26 - GREYTOWN TO ESHOWE FROM TAXI RANK IN GREYTOWN, BELL STREET, TURN LEFT INTO DURBAN STREET, PROCEED ALONG TO R74, CONTINUE TO R74, PASS MAPHUMLIC, ALONG R74 TO ISHOWE TAXI RANK AND RETURN TO GREYTOWN TAXI RANK ALONG THE SAME ROUTE.  12.4 202C72202C700054S26 - GREYTOWN TO MATIMATOLD FROM TAXI RANK IN GREYTOWN, BELL STREET, TURN RIGHT TO DURBAN STREET, ALONG TO R74 ALONG TO TURN RIGHT DS18, JOIN AND TURN RIGHT DS18 TO MATIMATOLD, OFFI-CADING AND LOADING PASSENGERS AND RETURN TO GREYTOWN, SARGEANT STREET TAXI RANK WITH SAME 12.5 202C72202C700054S37 - GREYTOWN TO ENTEMISMEN FROM TAXI RANK IN GREYTOWN, BELL STREET, TURN RIGHT TIO DURBAN STREET, PROCEED ALONG TO R74, PASS WELGEGIND, TURN RIGHT TO D77, CONTINUE TO ENTEMISMENI, OFFI-CADING AND LOADING, RETURN TO GREYTOWN TAXI RANK MITH SAME ROUTE  12.6 202C72202C700054S37 - GREYTOWN TO ENTEMISMENI FROM TAXI RANK IN GREYTOWN, BELL STREET, TURN RIGHT TO DURBAN STREET, CONTINUE ALONG TO R74, PASS WELGEGIND, TURN RIGHT TO D18, PASSENGERS, RETURN TO GREYTOWN, SARGEANT STREET TAXI RANK WITH SAME ROUTE  12.7 21006S20C700054S37 - GREYTOWN TO SHAME FROM TAXI RANK IN GREYTOWN, BELL STREET, TURN RIGHT TO DURBAN STREET, CONTINUE ALONG TO R74, PASS WELGEGIND, TURN RIGHT TO D18, PASSENGERS, GRETTOWN TO GREYTOWN, SARGEANT STREET TAXI RANK WITH SAME ROUTE  12.7 21006S20C700054S37 - GREYTOWN TO GREYTOWN, SARGEANT STREET TAXI RANK WITH SAME ROUTE  12.7 21006S20C700054S37 - GREYTOWN TO GREYTOWN, SOUR	9)	Vehicle Type: MINIBUS	10)	1 X 15 (SEATED) + 0 (STANDING)
FROM TAXI RANK IN GREYTOWN, BELL STREET, TURN LEFT INTO DURBAN STREET, PROCEED ALONG TO R74, PASS MUDEN, CONTINUE R74 TO WEENEN TAXI RANK, OFFICIADING AND LOADING PASSENGERS, RETURN TO SARGEART STREET, GREYTOWN TAXI RANK WITH SAME ROUTE PROCEED ALONG TO R32, PASS TUGELA FERRY, OFFICIADING ONLY, PROCEED ALONG R33 TO POMEROY, OFFICIADING AND R14 TURN LEFT ON R33, ALONG TO R33, PASS TUGELA FERRY, OFFICIADING ONLY, PROCEED ALONG R33 TO POMEROY, OFFICIADING AND RETURN WITH SAME ROUTE TO GREYTOWN TAXI RANK RANK PROCEED ALONG TO R34, CONTINUE TO R74, PASS MAPHUMULO, ALONG R54 TO ESHOWE THAN LERGE THAT DO BURBAN STREET, PROCEED ALONG TO R74, CONTINUE TO R74, PASS MAPHUMULO, ALONG R54 TO ESHOWE THAN LERGE THAN TO BURBAN STREET, PROCEED ALONG TO R74, CONTINUE TO R74, PASS MAPHUMULO, ALONG R54 TO ESHOWE THAN RANK AND RETURN TO GREYTOWN TAXI RANK ROUTE.  12.4 2202C72202C700054529 - GREYTOWN TO MATIMATOLO FROM TAXI RANK IN GREYTOWN, BELL STREET, TURN RIGHT TO DURBAN STREET, ALONG TO R74 ALONG TO TURN RIGHT DIST, JOIN AND TURN RIGHT DIST ON MATIMATION, OFFICIAL PROCEED ALONG TO R74 ALONG TO TURN RIGHT DIST, JOIN AND TURN RIGHT TO THE ROUTE OF TAXI RANK RIGHT STATE TAXI RANK WITH SAME ROUTE.  12.5 2202C72202C700054537 - GREYTOWN TO ENTEMBISWEN FROM TAXI RANK IN GREYTOWN, BELL STREET, TURN RIGHT INTO DURBAN STREET, ALONG TO R74 ALONG TO R74, PASS WELGEGIND, TURN RIGHT TO DURBAN STREET, PROCEED ALONG TO R74, PASS WELGEGIND, TURN RIGHT TO DURBAN STREET, CONTINUE ALONG TO R74, PASS WELGEGIND, TURN RIGHT TO DURBAN STREET, CONTINUE ALONG TO R74, PASS WELGEGIND, TURN RIGHT TO DURBAN STREET, CONTINUE ALONG TO R74, PASS WELGEGIND, TURN RIGHT TO DURBAN STREET, CONTINUE ALONG TO R74, PASS WELGEGIND, TURN RIGHT TO DURBAN STREET, CONTINUE ALONG TO R74, PASS WELGEGIND, TURN RIGHT TO DURBAN STREET, CONTINUE ALONG TO R74, PASS WELGEGIND, TURN RIGHT TO DURBAN STREET, TURN RIGHT TO DURBAN STREET. TURN RIGHT TO DURBAN STREET, TURN RIGHT TO DURBAN STREET, TURN	11)	Region: UMGUNGUNDLOVU		
WEENEN TAXI FANK, OFFLOADING AND LOADING PASSENGERS, RETURN TO SARGEART STREET, GREYTOWN TAXI RANK WITH SAME ROUTE 12.2 2020/22020/200063929. GOREYTOWN, BELL STREET, TURN RIGHT AND 774. TURN LEFT ON 833, ALONG TO 839, PASS TUGGLA FERRY, OFFLOADING ONLY, PROCEED ALONG RSS TO POMEROY, OFFLOADING AND LOADING AND RETURN WITH SAME ROUTE TO GREYTOWN TAXI RANK, SERGEART STREET. 12.3 2020/22027/1110054828. GREYTOWN TO ESHOWE FROM TAXI RANK IN GREYTOWN, SELL STREET, TURN LIEFT INTO DURBAN STREET, PROCEED ALONG TO 774, CONTINUE TO 774, PASS MAPHUMILO, ALONG R74 TO ESHOWE TAXI RANK AND RETURN TO GREYTOWN TAXI RANK ALONG TO 774, CONTINUE TO 774, PASS MAPHUMILO, ALONG R74 TO ESHOWE TAXI RANK AND RETURN TO GREYTOWN TAXI RANK ALONG TO THE SAME ROUTE. 12.4 2020/22020/20006929. GREYTOWN TO MATMATIOLD. 12.5 2020/22020/200064937. GREYTOWN TO MATMATIOLD. 12.6 2020/22020/200064937. GREYTOWN TO ENTEMBISWENI 12.5 2020/22020/200064937. GREYTOWN TO ENTEMBISWENI 12.6 2020/22020/200064937. GREYTOWN TO ENTEMBISWENI 12.6 2020/22020/200064937. GREYTOWN TO SHANE 12.6 2020/22020/200064939. GREYTOWN TO SHANE 12.7 2020/272020/200064939. GREYTOWN TO SHANE 12.8 2020/22020/200064939. GREYTOWN TO SHANE 12.9 2020/22020/200064939. GREYTOWN TO DURBAN 12.9 1006821004710054500. GREYTOWN TO SHANE 12.9 1006821004710054500. GREYTOWN TO SHANE 12.9 1006821004710054500. GREYTOWN TO SHANE 12.9 1006	12.1	2202C72202C700054526 - GREYTOWN TO WEENEN		
FROM TAXI RANK IN GREYTOWN, BELL STREET, TURN RIGHT AND R74, TURN LEFT ON R33, ALONG TO R33, PASS TUGELA FERRY, OFFLOADING ONLY, PROCEED ALONG R33 TO POMERGY, OFFLOADING AND LOADING AND RETURN WITH SAME ROUTE TO GREYTOWN TAXI RANK, SERGEART STREET FROM TAXI RANK IN GREYTOWN, TO SHOW.  2020/272/2071/T10084528 - GREYTOWN TO ESHOWE FROM TAXI RANK AND RETURN TO GREYTOWN TAXI RANK ALONG TO R74, CONTINUE TO R74, PASS MAPHUMULO, ALONG R74 TO ESHOWE TAXI RANK AND RETURN TO GREYTOWN TAXI RANK ALONG THE SAME ROUTE.  12.4 2020/272/2020/200645929 - GREYTOWN TO MATMATOLD.  12.6 PROM TAXI RANK IN GREYTOWN, BELL STREET, TURN RIGHT TO DURBAN STREET, ALONG TO R74 ALONG TO TURN RIGHT DS18, JOIN AND TURN RIGHT TO MATMATOLD.  12.5 PROM TAXI RANK IN GREYTOWN, BELL STREET, TURN RIGHT IN DURBAN STREET, ALONG TO R74 ALONG TO TURN RIGHT DS18, JOIN AND TURN RIGHT DS18.  12.6 PROM TAXI RANK IN GREYTOWN, BELL STREET, TURN RIGHT IN DURBAN STREET, PROCEED ALONG TO R74, PASS WELGEGIND, TURN RIGHT TO TAXI RANK WITH SAME ROUTE.  12.6 PROM TAXI RANK IN GREYTOWN, BELL STREET, TURN RIGHT IN DURBAN STREET, PROCEED ALONG TO R74, PASS WELGEGIND, TURN RIGHT TO SHAPE TO STANDARD STREET, PROCEED ALONG TO R74, PROCEED ALONG R74, TURN RIGHT TO SHAPE TO STANDARD STREET, PROCEED ALONG TO R74, PROCEED ALONG R74, TURN RIGHT TO DS18, CRESS AFRIENS, OFFLOADING AND LOADING ASSENGERS, TURN RIGHT TO GREYTOWN TAXI RANK WITH SAME ROUTE  12.7 1008521004F100364506 - GREYTOWN, BALL STREET, TURN RIGHT TO DURBAN STREET, CONTINUE ALONG TO R74, PROCEED ALONG R74, TURN RIGHT TO LEGAL CONTINUE TO DS18, TURN LEFT DS18, OFFLOADING AND LOADING RASSENGERS, TURN RIGHT TO DS18, CONTINUE TO DS18, TURN LEFT DS18, OFFLOADING AND LOADING RASSENGERS, TURN RIGHT TO LEGAL ON TINNE TO DS18, TURN LEFT DS18, OFFLOADING AND LOADING RASSENGERS, TURN RIGHT TO LEGAL ON TINNE TO DS18, TURN LEFT DS18, OFFLOADING AND LOADING RASSENGERS, TURN RIGHT TO LEGAL ON TINNE TO DS18, TURN LEFT DS18, OFFLOADING AND LOADING PASSENGERS, TURN RIGHT TO LEGAL ON THE ALONG TO DS18, OFFLOADING AND LOADING PASSENGE				
ONLY, PROCEED ALONG R33 TO POMEROY, OFFLOADING AND LOADING AND ETURN WITH SAME ROUTE TO GREYTOWN TAXI RANK, SERGEANT STREET.  12.4 2020C72020T110054528 - GREYTOWN TOLESHOWE FROM TAXI RANK IN GREYTOWN, AUGUST TO STREET, TURN LEFT INTO DURBAN STREET, PROCEED ALONG TO 7/4. CONTINUE TO 7/4, PASS MAPHUMULO, ALONG R74 TO ESHOWE TAXI RANK AND RETURN TO GREYTOWN TAXI RANK ALONG THE SAME ROUTE.  12.4 2020C72020C700054529 - GREYTOWN TO MATIMATOLO. FROM TAXI RANK ALONG THE SAME ROUTE.  12.6 TO MATIMATOLO, OFFLOADING AND LOADING PASSENGERS AND RETURN TO GREYTOWN, SARGEANT STREET TAXI RANK WITH SAME ROUTE.  12.5 2020C72020C700054537 - GREYTOWN TO ENTEMBISWENI FROM TAXI RANK IN GREYTOWN, SARGEANT STREET TAXI RANK WITH SAME ROUTE.  12.6 2020C72202C700054537 - GREYTOWN TO ENTEMBISWENI FROM TAXI RANK IN GREYTOWN, SARGEANT STREET TAXI RANK WITH SAME ROUTE.  12.6 2020C72202C700054537 - GREYTOWN TO ENTEMBISWENI FROM TAXI RANK WITH SAME ROUTE.  12.6 2020C72202C700054537 - GREYTOWN TO SHANE  FROM TAXI RANK IN GREYTOWN, BELL STREET, TURN RIGHT TO DURBAN STREET, PROCEED ALONG TO R74, PASS WELGEGIND, TURN RIGHT TO DURBAN STREET, PROCEED ALONG TO R74, PROCEED ALONG R74, TURN RIGHT TO DISR, PROCEED ALONG R74, TURN RIGHT TO DISR, CONTINUE ALONG TO R74, PROCEED ALONG R74, TURN RIGHT TO LOPOCH STREET, TURN RIGHT ALONG TO R74, PASS AHRENS, OFFLOADING AND LOADING PASSENGERS, CONTINUE ALONG TO R74, PASS AHRENS, OFFLOADING AND LOADING PASSENGERS, CONTINUE ALONG WITH R74, TURN RIGHT ALCE STREET, TURN RIGHT ALONG TO R74, PASS AHRENS, OFFL	12.2	2202C72202C700054532 - GREYTOWN TO POMEROY		
FROM TAXI RANK IN GREYTOWN, BELL STREET, TURN LEFT INTO DURBAN STREET, PROCEED ALONG TO R74, CONTINUE TO R74, PASS MARHUMULO, ALONG R74 TO ESHOWE TAXI RANK AND RETURN TO GREYTOWN TAXI RANK ALONG TO TURN RIGHT DS18, JOIN AND TURN RIGHT DS18 TO MATIMATOLO, OFFON MAT		ONLY, PROCEED ALONG R33 TO POMEROY, OFFLOADING AND LOADING AN		
MAPHUMULO, ALONG R74 TO ESHOWE TAXI RANK AND RETURN TO GREYTOWN TAXI RANK ALONG THE SAME ROUTE.  12.4 2020/72202/700054529 - GREYTOWN, DAITMATOLO FROM TAXI RANK IN GREYTOWN, BELL STREET, TURN RIGHT TO DURBAN STREET, ALONG TO R74 ALONG TO TURN RIGHT D518, JOIN AND TURN RIGHT D518 TO MATIMATOLO, OFFLOADING AND LOADING PASSENGERS AND RETURN TO GREYTOWN, SARGEANT STREET TAXI RANK WITH SAME ROUTE  12.5 22020/722020/700054537 - GREYTOWN TO ENTEMBISWENI FROM TAXI RANK IN GREYTOWN, BELL STREET, TURN RIGHT INTO DURBAN STREET, PROCEED ALONG TO R74, PASS WELGEGIND, TURN RIGHT TO D77, CONTINUE TO ENTEMBISWENI, OFFLOADING AND LOADING, RETURN TO GREYTOWN TAXI RANK WITH SAME ROUTE  12.6 2020/722020/700054523 - GREYTOWN TO SHANE FROM TAXI RANK IN GREYTOWN, BELL STREET, TURN RIGHT TO DURBAN STREET, CONTINUE ALONG TO R74, PROCEED ALONG R74, TURN RIGHT TO D518, PASS AHRENS, OFFLOADING AND LOADING PASSENGERS, TURN RIGHT TO D518, CONTINUE TO D518, TURN LEFT D518, OFFLOADING PASSENGERS, RETURN TO GREYTOWN, SARGEANT STREET TAXI RANK WITH SAME ROUTE  12.7 21006521004R10064506 - GREYTOWN TO DURBAN FROM TAXI RANK IN GREYTOWN, PROCEED ALONG R33. TURN LEFT M20 PISTERMARITZBURG, TURN LEFT TO M13A TO PINETOWN, JOIN CITY M.31 JUMP THE RIGHT OF GRANK D0.22 OFFLOADING PASSENGERS, CONTINUE, TURN RIGHT TO LEDWOLD STREET. TURN RIGHT AGAIN TO JOIN N3 TO GREYTOWN, SERGEANT STREET FANK.  12.8 2020/72207KA00054325 - GREYTOWN TO KRANSKOP FROM TAXI RANK IN GREYTOWN, PROCEED ALONG R33. TURN LEFT M20 PISTERMARITZBURG, TURN LEFT M3, JOIN N3, PROCEED ALONG TO SERGEANT STREET FANK.  12.8 2020/72207KA00054325 - GREYTOWN TO KRANSKOP FROM TAXI RANK IN GREYTOWN, BELL STREET, TURN RIGHT TO LEDWOLD STREET. TURN RIGHT AGAIN TO JOIN N3 TO GREYTOWN, SERGEANT STREET FANK.  12.9 2020/72207KA00054325 - GREYTOWN TO KRANSKOP FROM TAXI RANK IN GREYTOWN, BELL STREET, TURN RIGHT TO DURBAN STREET, PROCEED ALONG TO R74, PASS AHRENS, OFFLOADING AND LOADING PASSENGERS, CONTINUE ALONG TO KRANSKOP TAXI RANK, OFFLOADING AND LOADING PASSENGERS, RETURN WITH TAXI RANK MY GREYTOWN, BE	12.3	2202C722071T10054528 - GREYTOWN TO ESHOWE		
FROM TAXI RANK IN GREYTOWN, BELL STREET, TURN RIGHT TO DURBAN STREET, ALONG TO R74 ALONG TO TURN RIGHT D518, JOIN AND TURN RIGHT D518 TO MATIMATOLO, OFFLOADING AND LOADING PASSENGERS AND RETURN TO GREYTOWN, SARGEANT STREET TAXI RANK WITH SAME ROUTE  12.5  2202C72202C700064537 - GREYTOWN TO ENTEMBISWEN FROM TAXI RANK IN GREYTOWN, BELL STREET, TURN RIGHT INTO DURBAN STREET, PROCEED ALONG TO R74, PASS WELGEGIND, TURN RIGHT TO D77, CONTINUE TO ENTEMBISWEN), OFFLOADING AND LOADING, RETURN TO GREYTOWN TAXI RANK WITH SAME ROUTE  12.6  12.6  12.7				
RIGHT D518 TO MATIMATOLO, OFFLOADING AND LOADING PASSENGERS AND RETURN TO GREYTOWN, SARGEANT STREET TAXI RANK WITH SAME ROUTE  12.5 2202C72202C700054537 - GREYTOWN TO ENTEMBISWENI FROM TAXI RANK IN GREYTOWN, BELL STREET, TURN RIGHT INTO DURBAN STREET, PROCEED ALONG TO R74, PASS WELGEGIND, TURN RIGHT TO D77, CONTINUE TO ENTEMBISWENI, OFFLOADING AND LOADING, RETURN TO GREYTOWN TAXI RANK WITH SAME ROUTE  12.6 2202C72202C700054523 - GREYTOWN TO SHANE FROM TAXI RANK IN GREYTOWN, BELL STREET, TURN RIGHT TO DURBAN STREET, CONTINUE ALONG TO R74, PROCEED ALONG R74, TURN RIGHT D518, PASS AHRENS, OFFLOADING AND LOADING PASSENGERS, TURN RIGHT TO D518, CONTINUE TO D518, TURN LEFT D518, OFFLOADING PASSENGERS, RETURN TO GREYTOWN, SAGEANT STREET TAXI RANK WITH SAME ROUTE  12.7 21006S21004F10054506 - GREYTOWN TO DURBAN FROM TAXI RANK IN GREYTOWN, PROCEED ALONG R33, TURN LEFT M20 PIETERMARITZBURG, TURN LEFT TO M13A TO PINETOWN, JOIN CITY M 31 JUMP THE ROBOT, OFFLOADING PASSENGERS, CONTINUE, TURN RIGHT TALICE STREET, TURN RIGHT AGAIN TO JOIN N3, PROCEED ALONG TO ALICE RANK NO.22, OFFLOADING AND LOADING PASSENGERS, TURN RIGHT ALICE STREET, TURN RIGHT AGAIN TO JOIN N3 TO GREYTOWN, SERGEANT STREET FANK.  12.8 2202C72207KA00054525 - GREYTOWN TO KRANSKOP FROM TAXI RANK IN GREYTOWN, BELL STREET, TURN RIGHT INTO DURBAN STREET, PROCEED ALONG TO R74, PASS AHRENS, OFFLOADING AND LOADING PASSENGERS, CONTINUE ALONG WITH H74, TURN LEFT AGAIN TO KRANSKOP TAXI RANK, OFFLOADING AND LOADING PASSENGERS.  12.9 2202C72207KA00054525 - GREYTOWN TO JOHANNESBURG FROM TAXI RANK IN GREYTOWN, BELL STREET, TURN LEFT TO DURBAN STREET, PROCEED ALONG TO R74, PASS AHRENS, OFFLOADING AND LOADING PASSENGERS.  12.9 2202C72207KA00054525 - GREYTOWN TO JOHANNESBURG FROM TAXI RANK IN GREYTOWN, BELL STREET, TURN LEFT TO DURBAN STREET, PROCEED ALONG TO R74, PASS AHRENS, OFFLOADING AND LOADING PASSENGERS.  12.9 2202C72207KA00054525 - GREYTOWN TO JOHANNESBURG FROM TAXI RANK IN GREYTOWN, BELL STREET, TURN LEFT TO DURBAN STREET, PROCEED ALONG TO R74, CONTINUE TO NUDER P12-1	12.4	2202C72202C700054529 - GREYTOWN TO MATIMATOLO		
FROM TAXI RANK IN GREYTOWN, BELL STREET, TURN RIGHT INTO DURBAN STREET, PROCEED ALONG TO R74, PASS WELGEGIND, TURN RIGHT TO D77, CONTINUE TO ENTEMBISWENI, OFFLOADING AND LOADING, RETURN TO GREYTOWN TAXI RANK WITH SAME ROUTE  12.6 2202C72202C700054523 - GREYTOWN TO SHANE  FROM TAXI RANK IN GREYTOWN, BELL STREET, TURN RIGHT TO DURBAN STREET, CONTINUE ALONG TO R74, PROCEED ALONG R74, TURN RIGHT D518, PASS AHRENS, OFFLOADING AND LOADING PASSENGERS, TURN RIGHT TO D518, CONTINUE TO D518, TURN LEFT D518, OFFLOADING PASSENGERS, RETURN TO GREYTOWN, SARGEANT STREET TAXI RANK WITH SAME ROUTE  12.7 21006S21004R10054506 - GREYTOWN TO DURBAN  FROM TAXI RANK IN GREYTOWN, PROCEED ALONG R33. TURN LEFT M20 PIETERMARITZBURG, TURN LEFT TO M13A TO PINETOWN, JOIN CITY M31 JUMP THE ROBOT, OFFLOADING PASSENGERS, CONTINUE, TURN RIGHT TO LEOPOLD STREET, TURN LEFT M13, JOIN N3, PROCEED ALONG TO ALICE RANK NO.22, OFFLOADING AND LOADING PASSENGERS, CONTINUE, TURN RIGHT ALICE STREET, TURN RIGHT GAIN TO JOIN N3 TO GREYTOWN, SERGEANT STREET TRANK.  12.8 2202C72207KA00054525 - GREYTOWN TO KRANSKOP  FROM TAXI RANK IN GREYTOWN, BELL STREET, TURN RIGHT INTO DURBAN STREET, PROCEED ALONG TO R74, PASS AHRENS, OFFLOADING AND LOADING PASSENGERS, CONTINUE ALONG WITH R74, TURN LEFT AGAIN TO KRANSKOP TAXI RANK, OFFLOADING AND LOADING PASSENGERS, CONTINUE ALONG WITH R74, TURN LEFT TAGAIN TO KRANSKOP TAXI RANK, OFFLOADING AND LOADING PASSENGERS, CONTINUE ALONG WITH R74, TURN LEFT TO DURBAN STREET, PROCEED ALONG TO R74, CONTINUE TO MUDEN P12-1, ALONG TO WEENEN R12-2, ALONG TO COLENSO 12-3, CONTINUE ALONG TO JOIN R103, JOIN N3, CONTINUE ALONG N3, JOIN M2, TURN RIGHT TO BREE STREET, JURN RIGHT TO DURBAN ON R74 PROCEED ALONG TO TURN LEFT TO R32 CONTINUE ALONG TO JOIN R103, JOIN N3, CONTINUE ALONG NAD LOADING PASSENGERS.  RETURN WITH SAME ROUTE  ALTERNATIVE ROUTE  ALTERNATIVE ROUTE  FROM TAXI RANK IN GREYTOWN, BELL STREET, TURN RIGHT TO DURBAN ON R74 PROCEED ALONG TO TURN LEFT TO R32 CONTINUE ALONG TO R28 AND JOIN NAD CONTINUE TO JOIN R33, ALONG THAVELING TO R3		RIGHT D518 TO MATIMATOLO, OFFLOADING AND LOADING PASSENGERS A		
12.6 2202C7220ZC700054523 - GREYTOWN TO SHANE  FROM TAXI RANK IN GREYTOWN, BELL STREET, TURN RIGHT TO DURBAN STREET, CONTINUE ALONG TO R74, PROCEED ALONG R74, TURN RIGHT D518, PASS AHRENS, OFFLOADING AND LOADING PASSENGERS. TURN RIGHT TO D518, CONTINUE TO D518, TURN LEFT D518, OFFLOADING PASSENGERS, TURN RIGHT TO D518, CONTINUE TO D518, TURN LEFT D518, OFFLOADING PASSENGERS, TURN RIGHT TO D518, CONTINUE TO D518, TURN LEFT D518, OFFLOADING PASSENGERS, TURN RIGHT TO D518, CONTINUE TO D518, TURN LEFT D518, OFFLOADING PASSENGERS, TURN RIGHT TO D518, CONTINUE TO D518, TURN LEFT D518, OFFLOADING AND LOADING PASSENGERS, TURN RIGHT TO LEOPOLD STREET, TURN LEFT TO M13A TO PINETOWN, JOIN CITY M 31 JUMP THE ROBOT, OFFLOADING PASSENGERS, CONTINUE. TURN RIGHT TO LEOPOLD STREET, TURN LEFT M 13, JOIN N3, PROCEED ALONG TO ALICE RANK NO 22, OFFLOADING AND LOADING PASSENGERS, CONTINUE TURN RIGHT TO LEOPOLD STREET, TURN RIGHT AGAIN TO JOIN N3 TO GREYTOWN, SERGEANT STREET FANK.  12.8 2202C72207KA00054525 - GREYTOWN TO KRANSKOP  FROM TAXI RANK IN GREYTOWN, BELL STREET, TURN RIGHT INTO DURBAN STREET, PROCEED ALONG TO R74, PASS AHRENS, OFFLOADING AND LOADING PASSENGERS, CONTINUE ALONG TO STAN RESEARCH TO THE SAME ROUTE TO SERGEANT STREET TAXI RANK  12.9 2202C71205GJ10054530 - GREYTOWN TO JOHANNESBURG  FROM TAXI RANK IN GREYTOWN, BELL STREET, TURN LEFT TO DURBAN STREET, PROCEED ALONG TO R74, CONTINUE TO MUDEN P12-1, ALONG TO RESEARCH TO THE SAME ROUTE OF SAME RANK NO 258, KING GEORGE STREET, JOHANNESBURG, OFFLOADING AND LOADING PASSENGERS, RETURN WITH SAME ROUTE  ALTERNATIVE ROUTE  FROM TAXI RANK IN GREYTOWN, BELL STREET TURN RIGHT TO DURBAN STREET, PROCEED ALONG TO TURN LEFT TO R33 CONTINUE ALONG POMERON, DURBAN STREET, JOHANNESBURG, OFFLOADING AND LOADING PASSENGERS, RETURN WITH SAME ROUTE  FROM TAXI RANK IN GREYTOWN, BELL STREET, TURN RIGHT TO DURBAN OFFLOADING AND LOADING, RETURN TO SARGEANT STREET, ALONG TO KING GEORG	12.5	2202C72202C700054537 - GREYTOWN TO ENTEMBISWENI		
FROM TAXI RANK IN GREYTOWN, BELL STREET, TURN RIGHT TO DURBAN STREET, CONTINUE ALONG TO R74, PROCEED ALONG R74, TURN RIGHT D518, PASS AHRENS, OFFLOADING AND LOADING PASSENGERS, TURN RIGHT TO D518, CONTINUE TO D518, TURN LEFT D518, OFFLOADING PASSENGERS, TURN RIGHT TO D518, CONTINUE TO D518, TURN LEFT D518, OFFLOADING PASSENGERS, ROGEANT STREET TAXI RANK WITH SAME ROUTE  12.7 21006S21004R10054506 - GREYTOWN TO DURBAN  FROM TAXI RANK IN GREYTOWN, PROCEED ALONG R33, TURN LEFT M20 PIETERMARITZBURG, TURN LEFT TO M13A TO PINETOWN, JOIN CITY M. 31 JUMP THE ROBOT. OFFLOADING PASSENGERS, CONTINUE. TURN RIGHT TO LEOPORI STREET, TURN LEFT M. 13, JOIN N3. PROCEED ALONG TO ALICE RANK NO 22, OFFLOADING AND LOADING PASSENGERS, TURN RIGHT ALICE STREET, TURN RIGHT AGAIN TO JOIN N3 TO GREYTOWN, SENGEANT STREET RANK.  12.8 2202C72207KA00054525 - GREYTOWN TO KRANSKOP  FROM TAXI RANK IN GREYTOWN, BELL STREET, TURN RIGHT INTO DURBAN STREET, PROCEED ALONG TO R74, PASS AHRENS, OFFLOADING AND LOADING PASSENGERS, CONTINUE ALONG WITH AF4, TURN LEFT AGAIN TO KRANSKOP TAXI RANK, OFFLOADING AND LOADING PASSENGERS, CRETTOWN WITH THE SAME ROUTE TO SERGEANT STREET TAXI RANK  12.9 2202C72207KA00054520 - GREYTOWN TO JOHANNESBURG  FROM TAXI RANK IN GREYTOWN, BELL STREET, TURN LEFT TO DURBAN STREET, PROCEED ALONG TO R74, PASS AHRENS, OFFLOADING AND LOADING PASSENGERS, RETURN WITH SAME ROUTE  FROM TAXI RANK IN GREYTOWN, BELL STREET, TURN LEFT TO DURBAN STREET, JOHANNESBURG, OFFLOADING AND LOADING PASSENGERS, RETURN WITH SAME ROUTE  ALTERNATIVE ROUTE  FROM TAXI RANK IN GREYTOWN, BELL STREET, TURN RIGHT TO DURBAN ON R74 PROCEED ALONG TO TURN LEFT TO R32 CONTINUE ALONG POMERON, DUNDED PROCEED ALONG TO TURN LEFT TO R32 CONTINUE ALONG POMERON, DUNDED PROCEED ALONG TO JOIN R26 NEWCASTLE ALONG TO R26 PASSED STANDERTON AND HEILBURG ALONG TO R26 AND JOIN AND CONTINUE TO JOIN R37. ALONG TO R26 AND JOIN R26 NEWCASTLE ALONG TO R36 PASSED STANDERTON AND HEILBURG ALONG TO R26 AND JOIN RAND LOADING, PETURN WITH SAME ROUTE  FROM TAXI RANK IN GREYTOWN, PROCEED ALON				
D518, PASS AHRENS, OFFLOADING AND LOADING PASSENGERS, TURN RIGHT TO D518, CONTINUE TO D518, TURN LEFT D518, OFFLOADING PASSENGERS, RETURN TO GREYTOWN, SARGEANT STREET TAXI RANK WITH SAME ROUTE  12.7 21006S21004R10054506 - GREYTOWN TO DURBAN  FROM TAXI RANK IN GREYTOWN, PROCEED ALONG R33, TURN LEFT M20 PIETERMARITZBURG, TURN LEFT TO M13A TO PINETOWN, JOIN CITY M3 TO JUNP THE ROBOT, OFFLOADING PASSENGERS, CONTINUE, TURN RIGHT TO LEOPOLD STREET, TURN LEFT M 13, JOIN N3, PROCEED ALONG TO ALICE RANK NO 22, OFFLOADING AND LOADING PASSENGERS, TURN RIGHT ALICE STREET, TURN RIGHT AGAIN TO JOIN N3 TO GREYTOWN, SERGEANT STREET FANK.  12.8 2202C72207KA00054525 - GREYTOWN TO KRANSKOP  FROM TAXI RANK IN GREYTOWN, BELL STREET, TURN RIGHT INTO DURBAN STREET, PROCEED ALONG TO R74, PASS AHRENS, OFFLOADING AND LOADING PASSENGERS, CONTINUE ALONG WITH R74, TURN LEFT TAXI RANK.  12.9 2202C71205GJ10054530 - GREYTOWN TO JOHANNESBURG  FROM TAXI RANK IN GREYTOWN, BELL STREET, TURN LEFT TO DURBAN STREET, PROCEED ALONG TO R74, CONTINUE TO MUDEN P12-1, ALONG TO WEENEN R12-2, ALONG TO COLENSO 12-3, CONTINUE ALONG TO JOHN R103, ALONG R103, JOIN N3, CONTINUE ALONG N3, JOIN M2, TURN RIGHT TO BREE STREET, ALONG TO KING GEORGE TAXI RANK NO 25B, KING GEORGE STREET, JOHANNESBURG, OFFLOADING AND LOADING PASSENGERS, RETURN WITH SAME ROUTE  ALTERNATIVE ROUTE  FROM TAXI RANK IN GREYTOWN, BELL STREET TURN RIGHT TO DURBAN ON R74 PROCEED ALONG TO TURN LEFT TO R3 CONTINUE ALONG POMENCY, DUNDED PROCEED ALONG TO JOIN R2 NEWCASTLE ALONG TO R26 PASSED STANDERTON AND HEILBURG ALONG TO R28 AND JOIN AND CONTINUE TO JOIN M2 AND TURN RIGHT TO BREE STREET, ALONG TO REPTOWN, PROCEED ALONG TO TURN LEFT TO SHEPSTONE STREET, JOHANNESBURG, OFFLOADING AND LOADING PASSENGERS RETURN WITH THE SAME ROUTE  ALTERNATIVE ROUTE  FROM TAXI RANK IN GREYTOWN, PROCEED ALONG SERGEANT STREET, TURN LEFT TO SHEPSTONE STREET, ALONG THE ROUTE TO JOIN R33, ALONG TRAYELING TO R30 AND TURN RIGHT TO PHAZIWE WITH R33, OFFLOADING AND LOADING, RETURN TO SERGEANT STREET TAXI RANK TO GREYTOWN WITH	12.6	2202C72202C700054523 - GREYTOWN TO SHANE		
FROM TAXI RANK IN GREYTOWN, PROCEED ALONG R33, TURN LEFT M20 PIETERMARITZBURG, TURN LEFT TO M13A TO PINETOWN, JOIN CITY M.31 JUMP THE ROBOT, OFFLOADING PASSENGERS, CONTINUE, TURN RIGHT TO LEOPOLD STREET, TURN LEFT M.13, JOIN N3, PROCEED ALONG TO ALICE RANK NO.22, OFFLOADING AND LOADING PASSENGERS, TURN RIGHT ALICE STREET, TURN RIGHT AGAIN TO JOIN N3 TO GREYTOWN, SERGEANT STREET RANK.  12.8 2202C72207KA00054525 - GREYTOWN TO KRANSKOP FROM TAXI RANK IN GREYTOWN, BELL STREET, TURN RIGHT INTO DURBAN STREET, PROCEED ALONG TO R74, PASS AHRENS, OFFLOADING AND LOADING PASSENGERS, CONTINUE ALONG WITH R74, TURN LEFT AGAIN TO KRANSKOP TAXI RANK, OFFLOADING AND LOADING PASSENGERS, CONTINUE ALONG WITH R74, TURN LEFT AGAIN TO KRANSKOP TAXI RANK, OFFLOADING AND LOADING PASSENGERS, RETURN WITH THE SAME ROUTE TO SERGEANT STREET, TURN LEFT TO DURBAN STREET, PROCEED ALONG TO R74, CONTINUE TO MUDEN P12-1, ALONG T WEENEN R12-2, ALONG TO COLENSO 12-3, CONTINUE ALONG TO JOIN R103, ALONG R103, JOIN N3, CONTINUE ALONG N3, JOIN M2, TURN RIGHT TO BREE STREET, ALONG TO COLENSO 12-3, CONTINUE ALONG TO JOIN R103, ALONG R103, JOIN N3, CONTINUE ALONG N3, JOIN M2, TURN RIGHT TO BREE STREET, ALONG TO KING GEORGE TAXI RANK NO.25B, KING GEORGE STREET, JOHANNESBURG, OFFLOADING AND LOADING PASSENGERS, RETURN WITH SAME ROUTE  ALTERNATIVE ROUTE FROM TAXI RANK IN GREYTOWN, BELL STREET TURN RIGHT TO DURBAN ON R74 PROCEED ALONG TO TURN LEFT TO R33 CONTINUE ALONG POMEROY, DUNDEE PROCEED ALONG TO JOIN R26 NEWCASTLE ALONG TO R26 PASSED STANDERTON AND HEILBURG ALONG TO R26 AND JOIN AND CONTINUE TO JOIN N2 AND TURN RIGHT TO BURES TREET, LONG TO R26 PASSED STANDERTON AND HEILBURG ALONG TO R26 AND JOIN AND CONTINUE TO JOIN N2 AND TURN RIGHT TO PHAZIWE WITH R33, OFFLOADING AND LOADING, RETURN TO SARGEANT STREET TAXI RANK TO GREYTOWN WITH SAME ROUTE  FROM TAXI RANK IN GREYTOWN, PROCEED ALONG SERGEANT STREET, TURN LEFT TO SHEPSTONE STREET, ALONG THE ROUTE, TO JOIN R33, ALONG TRAVELING TO R33 AND TURN RIGHT TO PHAZIWE WITH R33, OFFLOADING AND LOADING, RETURN TO SE		D518, PASS AHRENS, OFFLOADING AND LOADING PASSENGERS, TURN RIG	HT TO D	518, CONTINUE TO D518, TURN LEFT D518, OFFLOADING
JUMP THE ROBOT, OFFLOADING PASSENGERS, CONTINUE, TURN RIGHT TO LEOPOLD STREET, TURN 18, JOIN N3, PROCEED ALONG TO ALICE RANK NO.22, OFFLOADING AND LOADING PASSENGERS, TURN RIGHT ALICE STREET, TURN RIGHT AGAIN TO JOIN N3 TO GREYTOWN, SERGEANT STREET RANK.  12.8 2202C72207KA00054525 - GREYTOWN TO KRANSKOP  FROM TAXI RANK IN GREYTOWN, BELL STREET, TURN RIGHT INTO DURBAN STREET, PROCEED ALONG TO R74, PASS AHRENS, OFFLOADING AND LOADING PASSENGERS, CONTINUE ALONG WITH R74, TURN LEFT AGAIN TO KRANSKOP TAXI RANK, OFFLOADING AND LOADING PASSENGERS, CONTINUE ALONG WITH R74, TURN LEFT TO DURBAN STREET, PROCEED ALONG TO R74, CONTINUE TO MUDEN P12-1, ALONG TO WEENEN RI2-2, ALONG TO COLENSO 12-3, CONTINUE ALONG TO JOIN R103, ALONG R103, JOIN N3, CONTINUE TO MUDEN P12-1, ALONG TO BREE STREET, ALONG TO KING GEORGE TAXI RANK NO.25B, KING GEORGE STREET, JOHANNESBURG, OFFLOADING AND LOADING PASSENGERS, RETURN WITH SAME ROUTE  ALTERNATIVE ROUTE  FROM TAXI RANK IN GREYTOWN, BELL STREET TURN RIGHT TO DURBAN ON R74 PROCEED ALONG TO TURN LEFT TO R33 CONTINUE ALONG POMEROY, DUNDEE PROCEED ALONG TO JOIN R26 NEWCASTLE ALONG TO R26 PASSED STANDERTON AND HEILBURG ALONG TO R26 AND JOIN AND CONTINUE TO JOIN M2 AND TURN RIGHT TO BREE STREET ALONG TO KING GEORGE STREET, JOHANNESBURG, OFFLOADING AND LOADING PASSENGERS RETURN WITH THE SAME R  FROM TAXI RANK IN GREYTOWN, PROCEED ALONG SERGEANT STREET ALONG TO KING GEORGE STREET, JOHANNESBURG, OFFLOADING AND LOADING PASSENGERS RETURN WITH THE SAME R  FROM TAXI RANK IN GREYTOWN, PROCEED ALONG SERGEANT STREET, TURN LEFT TO SHEPSTONE STREET, ALONG THE ROUTE, TO JOIN R33, ALONG TRAVELING TO R33 AND TURN RIGHT TO PHAZIWE WITH R33, OFFLOADING AND LOADING, RETURN TO SARGEANT STREET TAXI RANK TO GREYTOWN WITH SAME ROUTE  FROM TAXI RANK IN GREYTOWN, PROCEED ALONG SERGEANT STREET, TURN LEFT TO SHEPSTONE STREET, ALONG THE ROUTE, TO JOIN R33, ALONG TRAVELING TO R33 AND TURN RIGHT TO PHAZIWE WITH R33, OFFLOADING AND LOADING, RETURN TO SARGEANT STREET TAXI RANK TO GREYTOWN WITH SAME ROUTE  FROM TAXI RANK IN GR	12.7	21006S21004R10054506 - GREYTOWN TO DURBAN		
FROM TAXI RANK IN GREYTOWN, BELL STREET, TURN RIGHT INTO DURBAN STREET, PROCEED ALONG TO R74, PASS AHRENS, OFFLOADING AND LOADING PASSENGERS, CONTINUE ALONG WITH R74, TURN LEFT AGAIN TO KRANSKOP TAXI RANK, OFFLOADING AND LOADING PASSENGERS, RETURN WITH THE SAME ROUTE TO SERGEANT STREET TAXI RANK  12.9  2202C71205GJ10054530 - GREYTOWN TO JOHANNESBURG  FROM TAXI RANK IN GREYTOWN, BELL STREET, TURN LEFT TO DURBAN STREET, PROCEED ALONG TO R74, CONTINUE TO MUDEN P12-1, ALONG T WEENEN R12-2, ALONG TO COLENSO 12-3, CONTINUE ALONG TO JOIN R103, ALONG R103, JOIN N3, CONTINUE ALONG N3, JOIN M2, TURN RIGHT TO BREE STREET, ALONG TO KING GEORGE TAXI RANK NO.25B, KING GEORGE STREET, JOHANNESBURG, OFFLOADING AND LOADING PASSENGERS, RETURN WITH SAME ROUTE  ALTERNATIVE ROUTE FROM TAXI RANK IN GREYTOWN, BELL STREET TURN RIGHT TO DURBAN ON R74 PROCEED ALONG TO TURN LEFT TO R33 CONTINUE ALONG POMEROY, DUNDEE PROCEED ALONG TO JOIN R26 NEWCASTLE ALONG TO R26 PASSED STANDERTON AND HEILBURG ALONG TO R26 AND JOIN NA AND CONTINUE TO JOIN M2 AND TURN RIGHT TO BREE STREET ALONG TO KING GEORGE STREET, JOHANNESBURG, OFFLOADING AND LOADING PASSENGERS RETURN WITH THE SAME R FROM TAXI RANK IN GREYTOWN, PROCEED ALONG SERGEANT STREET, TURN LEFT TO SHEPSTONE STREET, ALONG THE ROUTE, TO JOIN R33, ALONG TRAVELING TO R33 AND TURN RIGHT TO PHAZIWE WITH R33, OFFLOADING AND LOADING, RETURN TO SARGEANT STREET TAXI RANK TO GREYTOWN WITH SAME ROUTE FROM TAXI RANK IN GREYTOWN, PROCEED ALONG SERGEANT STREET, TURN LEFT TO SHEPSTONE STREET, ALONG THE ROUTE, TO JOIN R33, ALONG TRAVELING TO R33 AND TURN RIGHT TO PHAZIWE WITH R33, OFFLOADING AND LOADING, RETURN TO SARGEANT STREET TAXI RANK TO GREYTOWN WITH SAME ROUTE FROM TAXI RANK IN GREYTOWN, PROCEED ALONG SERGEANT STREET, TURN LEFT TO SHEPSTONE STREET, ALONG THE ROUTE, TO JOIN R33, ALONG TRAVELING TO R33 AND TURN RIGHT TO PHAZIWE WITH R33, OFFLOADING AND LOADING, RETURN TO SERGEANT STREET TAXI RANK TO GREYTOWN WITH SAME ROUTE FROM TAXI RANK IN GREYTOWN, PROCEED ALONG SERGEANT STREET, TURN LEFT TO SHEPSTONE ST		JUMP THE ROBOT, OFFLOADING PASSENGERS, CONTINUE, TURN RIGHT TO ALICE RANK NO.22, OFFLOADING AND LOADING PASSENGERS, TURN RIGH	LEOPO	OLD STREET, TURN LEFT M.13, JOIN N3, PROCEED ALONG TO
LOADING PASSENGERS, CONTINUE ALONG WITH R74, TURN LEFT AGAIN TO KRANSKOP TAXI RANK, OFFLOADING AND LOADING PASSENGERS, RETURN WITH THE SAME ROUTE TO SERGEANT STREET TAXI RANK  12.9 2202C71205GJ10054530 - GREYTOWN TO JOHANNESBURG  FROM TAXI RANK IN GREYTOWN, BELL STREET, TURN LEFT TO DURBAN STREET, PROCEED ALONG TO R74, CONTINUE TO MUDEN P12-1, ALONG T WEENEN R12-2, ALONG TO COLENSO 12-3, CONTINUE ALONG TO JOIN R103, ALONG R103, JOIN N3, CONTINUE ALONG N3, JOIN M2, TURN RIGHT TO BREE STREET, ALONG TO KING GEORGE TAXI RANK NO.25B, KING GEORGE STREET, JOHANNESBURG, OFFLOADING AND LOADING PASSENGERS, RETURN WITH SAME ROUTE  ALTERNATIVE ROUTE  FROM TAXI RANK IN GREYTOWN, BELL STREET TURN RIGHT TO DURBAN ON R74 PROCEED ALONG TO TURN LEFT TO R33 CONTINUE ALONG POMEROY, DUNDEE PROCEED ALONG TO JOIN R26 NEWCASTLE ALONG TO R26 PASSED STANDERTON AND HEILBURG ALONG TO R26 AND JOIN N AND CONTINUE TO JOIN M2 AND TURN RIGHT TO BREE STREET ALONG TO KING GEORGE STREET, JOHANNESBURG, OFFLOADING AND LOADING PASSENGERS RETURN WITH THE SAME R  FROM TAXI RANK IN GREYTOWN, PROCEED ALONG SERGEANT STREET, TURN LEFT TO SHEPSTONE STREET, ALONG THE ROUTE, TO JOIN R33, ALONG TRAVELING TO R33 AND TURN RIGHT TO PHAZIWE WITH R33, OFFLOADING AND LOADING, RETURN TO SARGEANT STREET TAXI RANK TO GREYTOWN WITH SAME ROUTE  FROM TAXI RANK IN GREYTOWN, BELL STREET, TURN RIGHT INTO DURBAN STREET, PROCEED ALONG TO R74, PASS WELGEGIND, TURN RIGHT TO D77, CONTINUE TO ENTEMBISWENI, OFFLOADING AND LOADING, RETURN TO GREYTOWN TAXI RANK WITH SAME ROUTE  FROM TAXI RANK IN GREYTOWN, PROCEED ALONG SERGEANT STREET, TURN LEFT TO SHEPSTONE STREET, ALONG THE ROUTE, TO JOIN R33, ALONG TRAVELING TO R33 AND TURN RIGHT TO PHAZIWE  FROM TAXI RANK IN GREYTOWN, PROCEED ALONG SERGEANT STREET, TURN LEFT TO SHEPSTONE STREET, ALONG THE ROUTE, TO JOIN R33, ALONG TRAVELING TO R33 AND TURN RIGHT TO PHAZIWE WITH R33, OFFLOADING AND LOADING, RETURN TO SERGEANT STREET TAXI RANK TO GREYTOWN WITH SAME ROUTE  12.11 2202C72202TQ10054527 - GREYTOWN TO STANGER  FROM TAXI RANK IN GREYTOWN	12.8	2202C72207KA00054525 - GREYTOWN TO KRANSKOP		
FROM TAXI RANK IN GREYTOWN, BELL STREET, TURN LEFT TO DURBAN STREET, PROCEED ALONG TO R74, CONTINUE TO MUDEN P12-1, ALONG T WEENEN R12-2, ALONG TO COLENSO 12-3, CONTINUE ALONG TO JOIN R103, ALONG R103, JOIN N3, CONTINUE ALONG N3, JOIN M2, TURN RIGHT TO BREE STREET, ALONG TO KING GEORGE TAXI RANK NO.25B, KING GEORGE STREET, JOHANNESBURG, OFFLOADING AND LOADING PASSENGERS, RETURN WITH SAME ROUTE  ALTERNATIVE ROUTE FROM TAXI RANK IN GREYTOWN, BELL STREET TURN RIGHT TO DURBAN ON R74 PROCEED ALONG TO TURN LEFT TO R33 CONTINUE ALONG POMEROY, DUNDEE PROCEED ALONG TO JOIN R26 NEWCASTLE ALONG TO R26 PASSED STANDERTON AND HEILBURG ALONG TO R26 AND JOIN N AND CONTINUE TO JOIN M2 AND TURN RIGHT TO BREE STREET ALONG TO KING GEORGE STREET, JOHANNESBURG, OFFLOADING AND LOADING PASSENGERS RETURN WITH THE SAME R FROM TAXI RANK IN GREYTOWN, PROCEED ALONG SERGEANT STREET, TURN LEFT TO SHEPSTONE STREET, ALONG THE ROUTE, TO JOIN R33, ALONG TRAVELING TO R33 AND TURN RIGHT TO PHAZIWE WITH R33, OFFLOADING AND LOADING, RETURN TO SARGEANT STREET TAXI RANK TO GREYTOWN WITH SAME ROUTE  FROM TAXI RANK IN GREYTOWN, BELL STREET, TURN RIGHT INTO DURBAN STREET, PROCEED ALONG TO R74, PASS WELGEGIND, TURN RIGHT TO D77, CONTINUE TO ENTEMBISWENI, OFFLOADING AND LOADING, RETURN TO GREYTOWN TAXI RANK WITH SAME ROUTE  12.10  2202C72202C700054536 - GREYTOWN TO PHAZIWE FROM TAXI RANK IN GREYTOWN, PROCEED ALONG SERGEANT STREET, TURN LEFT TO SHEPSTONE STREET, ALONG THE ROUTE, TO JOIN R33, ALONG TRAVELING TO R33 AND TURN RIGHT TO PHAZIWE WITH R33, OFFLOADING AND LOADING, RETURN TO SERGEANT STREET TAXI RANK TO GREYTOWN WITH SAME ROUTE  12.11  2202C72202C700054527 - GREYTOWN TO STANGER FROM TAXI RANK IN GREYTOWN, BELL STREET, TURN RIGHT INTO DURBAN STREET, PROCEED ALONG TO R74, DIRECT TO STANGER, OFFLOADING FROM TAXI RANK IN GREYTOWN, BELL STREET, TURN RIGHT INTO DURBAN STREET, PROCEED ALONG TO R74, DIRECT TO STANGER, OFFLOADING		LOADING PASSENGERS, CONTINUE ALONG WITH R74, TURN LEFT AGAIN TO		
WEENEN R12-2, ALONG TO COLÉNSO 12-3, CONTINUE ALONG TO JOIN R103, ALONG R103, JOIN N3, CONTINÚE ALONG N3, JOIN M2, TURN RIGHT TO BREE STREET, ALONG TO KING GEORGE TAXI RANK NO.25B, KING GEORGE STREET, JOHANNESBURG, OFFLOADING AND LOADING PASSENGERS, RETURN WITH SAME ROUTE  ALTERNATIVE ROUTE  FROM TAXI RANK IN GREYTOWN, BELL STREET TURN RIGHT TO DURBAN ON R74 PROCEED ALONG TO TURN LEFT TO R33 CONTINUE ALONG POMEROY, DUNDEE PROCEED ALONG TO JOIN R26 NEWCASTLE ALONG TO R26 PASSED STANDERTON AND HEILBURG ALONG TO R26 AND JOIN N AND CONTINUE TO JOIN M2 AND TURN RIGHT TO BREE STREET ALONG TO KING GEORGE STREET, JOHANNESBURG, OFFLOADING AND LOADING PASSENGERS RETURN WITH THE SAME R  FROM TAXI RANK IN GREYTOWN, PROCEED ALONG SERGEANT STREET, TURN LEFT TO SHEPSTONE STREET, ALONG THE ROUTE, TO JOIN R33, ALONG TRAVELING TO R33 AND TURN RIGHT TO PHAZIWE WITH R33, OFFLOADING AND LOADING, RETURN TO SARGEANT STREET TAXI RANK TO GREYTOWN WITH SAME ROUTE  FROM TAXI RANK IN GREYTOWN, BELL STREET, TURN RIGHT INTO DURBAN STREET, PROCEED ALONG TO R74, PASS WELGEGIND, TURN RIGHT TO D77, CONTINUE TO ENTEMBISWENI, OFFLOADING AND LOADING, RETURN TO GREYTOWN TAXI RANK WITH SAME ROUTE  12.10  12.10  12.11  2202C72202C700054536 - GREYTOWN TO PHAZIWE WITH R33, OFFLOADING AND LOADING, RETURN TO SERGEANT STREET, TO JOIN R33, ALONG TRAVELING TO R33 AND TURN RIGHT TO PHAZIWE WITH R33, OFFLOADING AND LOADING, RETURN TO SERGEANT STREET TAXI RANK TO GREYTOWN WITH SAME ROUTE  12.11  2202C72202C700054527 - GREYTOWN TO STANGER  FROM TAXI RANK IN GREYTOWN, BELL STREET, TURN RIGHT INTO DURBAN STREET, PROCEED ALONG TO R74, DIRECT TO STANGER, OFFLOADING FROM TAXI RANK IN GREYTOWN, BELL STREET, TURN RIGHT INTO DURBAN STREET, PROCEED ALONG TO R74, DIRECT TO STANGER, OFFLOADING FROM TAXI RANK IN GREYTOWN, BELL STREET, TURN RIGHT INTO DURBAN STREET, PROCEED ALONG TO R74, DIRECT TO STANGER, OFFLOADING	12.9	2202C71205GJ10054530 - GREYTOWN TO JOHANNESBURG		
FROM TAXI RANK IN GREYTOWN, BELL STREET TURN RIGHT TO DURBAN ON R74 PROCEED ALONG TO TURN LEFT TO R33 CONTINUE ALONG POMEROY, DUNDEE PROCEED ALONG TO JOIN R26 NEWCASTLE ALONG TO R26 PASSED STANDERTON AND HEILBURG ALONG TO R26 AND JOIN AND CONTINUE TO JOIN M2 AND TURN RIGHT TO BREE STREET ALONG TO KING GEORGE STREET, JOHANNESBURG, OFFLOADING AND LOADING PASSENGERS RETURN WITH THE SAME R FROM TAXI RANK IN GREYTOWN, PROCEED ALONG SERGEANT STREET, TURN LEFT TO SHEPSTONE STREET, ALONG THE ROUTE, TO JOIN R33, ALONG TRAVELING TO R33 AND TURN RIGHT TO PHAZIWE WITH R33, OFFLOADING AND LOADING, RETURN TO SARGEANT STREET TAXI RANK TO GREYTOWN WITH SAME ROUTE FROM TAXI RANK IN GREYTOWN, BELL STREET, TURN RIGHT INTO DURBAN STREET, PROCEED ALONG TO R74, PASS WELGEGIND, TURN RIGHT TO D77, CONTINUE TO ENTEMBISWENI, OFFLOADING AND LOADING, RETURN TO GREYTOWN TAXI RANK WITH SAME ROUTE  12.10  12.10  12.11  12.11  12.12  12.12  12.13  12.14  12.15  12.16  12.16  12.17  12.17  12.18  12.18  12.18  12.19  12.19  12.19  12.10  12.10  12.10  12.10  12.11  12.11  12.11  12.11  12.11  12.11  12.11  12.12  12.12  12.13  12.14  12.15  12.16  12.16  12.16  12.17  12.17  12.18  12.18  12.18  12.19  12.19  12.19  12.10  12.10  12.10  12.10  12.11  12.11  12.11  12.11  12.11  12.12  12.13  12.14  12.15  12.16  12.16  12.17  12.18  12.18  12.18  12.18  12.18  12.19  12.19  12.10  12.10  12.10  12.11  12.10  12.11  12.11  12.11  12.11  12.12  12.12  12.13  12.14  12.15  12.16  12.16  12.17  12.18  12.18  12.18  12.18  12.18  12.18  12.18  12.18  12.19  12.10  12.11  12.10  12.11  12.11		WEENEN R12-2, ALONG TO COLENSO 12-3, CONTINUE ALONG TO JOIN R103 BREE STREET, ALONG TO KING GEORGE TAXI RANK NO.25B, KING GEORGE	B, ALONO	G R103, JOIN N3, CONTINUE ALONG N3, JOIN M2, TURN RIGHT TO
D77, CONTINUE TO ENTEMBISWENI, OFFLOADING AND LOADING, RETURN TO GREYTOWN TAXI RANK WITH SAME ROUTE  12.10  2202C72202C700054536 - GREYTOWN TO PHAZIWE  FROM TAXI RANK IN GREYTOWN, PROCEED ALONG SERGEANT STREET, TURN LEFT TO SHEPSTONE STREET, ALONG THE ROUTE, TO JOIN R33, ALONG TRAVELING TO R33 AND TURN RIGHT TO PHAZIWE WITH R33, OFFLOADING AND LOADING, RETURN TO SERGEANT STREET TAXI RANK TO GREYTOWN WITH SAME ROUTE  12.11  2202C722027Q10054527 - GREYTOWN TO STANGER  FROM TAXI RANK IN GREYTOWN, BELL STREET, TURN RIGHT INTO DURBAN STREET, PROCEED ALONG TO R74, DIRECT TO STANGER, OFFLOADING		PROM TAXI RANK IN GREYTOWN, BELL STREET TURN RIGHT TO DURBAN O POMEROY, DUNDEE PROCEED ALONG TO JOIN R26 NEWCASTLE ALONG TO AND CONTINUE TO JOIN M2 AND TURN RIGHT TO BREE STREET ALONG TO PASSENGERS RETURN WITH THE SAME R FROM TAXI RANK IN GREYTOWN, PROCEED ALONG SERGEANT STREET, THALONG TRAVELING TO R33 AND TURN RIGHT TO PHAZIWE WITH R33, OFFLIC	) R26 P <i>A</i> KING GI URN LEF	ASSED STANDERTON AND HEILBURG ALONG TO R26 AND JOIN N3 EORGE STREET, JOHANNESBURG, OFFLOADING AND LOADING TO SHEPSTONE STREET, ALONG THE ROUTE, TO JOIN R33,
2202C72202C700054536 - GREYTOWN TO PHAZIWE     FROM TAXI RANK IN GREYTOWN, PROCEED ALONG SERGEANT STREET, TURN LEFT TO SHEPSTONE STREET, ALONG THE ROUTE, TO JOIN R33, ALONG TRAVELING TO R33 AND TURN RIGHT TO PHAZIWE WITH R33, OFFLOADING AND LOADING, RETURN TO SERGEANT STREET TAXI RANK TO GREYTOWN WITH SAME ROUTE  12.11 2202C722027Q10054527 - GREYTOWN TO STANGER     FROM TAXI RANK IN GREYTOWN, BELL STREET, TURN RIGHT INTO DURBAN STREET, PROCEED ALONG TO R74, DIRECT TO STANGER, OFFLOADING				
ALONG TRAVELING TO R33 AND TURN RIGHT TO PHAZIWE WITH R33, OFFLOADING AND LOADING, RETURN TO SERGEANT STREET TAXI RANK TO GREYTOWN WITH SAME ROUTE  12.11 2202C722027Q10054527 - GREYTOWN TO STANGER FROM TAXI RANK IN GREYTOWN, BELL STREET, TURN RIGHT INTO DURBAN STREET, PROCEED ALONG TO R74, DIRECT TO STANGER, OFFLOADING	12.10			
FROM TAXI RANK IN GREYTOWN, BELL STREET, TURN RIGHT INTO DURBAN STREET, PROCEED ALONG TO R74, DIRECT TO STANGER, OFFLOADING		ALONG TRAVELING TO R33 AND TURN RIGHT TO PHAZIWE WITH R33, OFFLO		
	12.11	2202C722027Q10054527 - GREYTOWN TO STANGER		
<u>'</u>				



LGKZNG43-2023-JAN

**REGION: ALL** 

Application Number: APP0142740

Applicant: ZT DUBE ID NO. 7406125415085 Association: NOT AVAILABLE 3)

**Existing Licence Holder:** NOT APPLICABLE **ID NO.** NOT APPLICABLE 5)

Type of application: NEW OPERATING LICENCE 7)

Vehicle Type: METERED TAXI 9) 11) Region: KING CETSHWAYO

Gazette Number: LGKZNG43-2023-JAN 2)

**Applicant Address:** P O BOX 7203 ESIKHAWINI 4)

Existing Licence Holder Address: NOT APPLICABLE 6)

Operating Licence Number: NOTAVAILABLE 8)

1 X 0-8 (SEATED) + 0 (STANDING) 10)

KZPRERC2874205 - FROM WASTE CENTRE WAREHOUSE CC LAKE SIDE MALL, RICHARDS BAY TO VARIOUS DESTINATION POINTS WITHIN A FIFTY (50) KILOMETERS RADIUS AND RETURN. 12.1



LGKZNG43-2023-JAN

**REGION: ALL** 

**Application Number:** APP0145203

Applicant: B NCWANE 3) ID NO. 6012215323089

Association: MIDLLOVO TAXI ASSOCIATION

**Existing Licence Holder:** NOT APPLICABLE **ID NO.** NOT APPLICABLE 5)

Type of application: NEW OPERATING LICENCE 7)

Vehicle Type: MINIBUS 9) Region: NINGIZMU 1

11)

Gazette Number: LGKZNG43-2023-JAN 2)

4) Applicant Address: MİD ILLOVO SCHOOL P O MID ILLOVO KWA-ZULU NATAL 3750

**Existing Licence Holder Address:** NOT APPLICABLE 6)

Operating Licence Number: LGKZN1103000582 8)

1 X 15 (SEATED) + 0 (STANDING) 10)

12.1 2209WC2209WC00050590 - KWAMKHONTO TO ISIPINGO

2209WC2209WC00050590 - KWAMKHONTO TO ISIPINGO
STARTING POINT AT KWAMKHONTO SUPERMARKET AND TURN RIGHT TO UMKHOMAZI ROAD WHICH IS L674 AND TURN RIGHT TO L675 WHICH IS
GOING TO EMATSHOLWANE HIGH SCHOOL TURN BACK TO THE ROAD L674 CONTINUE AND PASS YISE HIGH SCHOOL IN THAT ROAD CONTINUE UNTIL
YOU REACH EMATSHOLWANE AND PASS KWAMPOFANA HIGH PRIMARY UNTIL YOU REACH D1066 TURN WITH IT ON THE RING BACK AND JOIN THE
ROAD D1143 TURN LEFT AND REACH THE ROAD D158 PASS IT AND CROSS ULLOVU RIVER GOING STRAIGHT AND CONTINUE YOU WILL FIND JABULA
SUPERMARKET ON YOUR LEFT TURN LEFT BEFORE YOU REACH THE T- JUNCTION TAKE ESTON ROAD AND PASS MID ILLOVO WHERE WE MEET.
PASS ESTMONT ROAD ON THE RIGHT HAND SIDE PASS CALTEX GARAGE ON THE RIGHT ON YOUR LEFT THERE IS MID ILLOVO OPOLICE STATION
OPPOSITE POLICE STATION THERE IS A SPAR SUPERMARKET PASS THE RIVER (MSUNDUZI RIVER) GOING STRAIGHT THERE IS ROAD ON YOUR LEFT
ESTON ROAD PASS D148 WHICH IS GOING STRAIGHT WITH ESTON ROAD UNTIL YOU REACH RICHMOND ROAD WHICH IS R624 (R56) TAKE RIGHT
WHICH IS R624 YOU WILL FIND TANGBURGH ROAD WHICH IS R603 AND PASS D175 WHICH IS ON YOUR LEFT AND PASS GUNTREE STORE WHICH IS
ON YOUR RIGHT IF YOU ARE GOING WITH KINGSBURG ROAD AND PASS EZIMWINI AT YOUR RIGHT SIDE GO DOWN WITH TANGSBURG ROAD YOU
WILL FIND D545 WHICH IS GOING TO EMAKHOLWENI AND TURN AT THE RING AND JOIN KINGSBURG ROAD AND CONTINUE AND TAKE D2174 AND
PASS EPITILA H.P. SCHOOL AND PASS D2174 WHICH IS AT YOUR RIGHT AND PASS L633 AT YOUR RIGHT AND ENTER WE TAKE NEW LOADS AT
UMBUMBULU COURT AND WE PASS UMBUMBULU POLICE STATION PASS SIBUSISIWE HIGH SCHOOL AND PASS P740 AT YOUR RIGHT AND PASS D993
WHICH TURNS AT YOUR RIGHT AND PASS D994 WHICH IS AT YOUR RIGHT AND PASS FOLWENI LOCATION AND PASS PASS ENSIMBINI LOCATION WHICH IS
AT YOUR RIGHT AND CROSS THE RIVER IZIMBOKODO AND PASS MALUKAZI AND PASS SHELL GARAGE WHICH IS AT YOUR LEFT AND ENTER LEFT
M35 OLD MAIN ROAD M35 AND PASS BP GARAGE AND RAILWAY STATION IN JADWART STREET AND ENTER LEFT IN ALEXANDRA AVENUE ENTER
WITH LEFT WHERE YOU WILL FIND AN APP

12.2

WITH LEFT WHERE YOU WILL FIND AN APPROVED TAXI RANK AND RETURN.

2209WC2209WC00050591 - MPEKULA TO ISIPINGO
FROM MPEKULA TURN ON THE RIGHT HAND SIDE TO MANGWANENI AND WE TURN BACK JOIN THE ROAD D1143 WHICH IS GOING TO NGILANYONI
AND RETURN AND PASS UMBO CLINIC ON YOUR LEFT HAND SIDE AND NGILANYONI H.P SCHOOL AND CONTINUE YOU WILL. FIND EMANGWANENI
AND RETURN WITH D1143 UNTIL YOU REACH D1065 ENTER WITH D1065 IT COMES TO EMAHLAVINI AND TURN AT THE
KWAMAKHONELA STORE AND RETURN AND JOIN D1143 CROSS ILLOVU AND TURN AT L64 ON YOUR RIGHT WHICH IS GOING TO ISIGODI WHERE YOU
REACH AN APPROVED TAXI RANK AND RETURN AND JOIN D1143 CROSS ILLOVU AND TURN AT L64 ON YOUR RIGHT WHICH IS GOING TO ISIGODI WHERE YOU
REACH AN APPROVED TAXI RANK AND RETURN BACK AGAIN AND JOIN D1143 UNTIL WE REACH THE ROAD D158 ON THE LEFT HAND SIDE AND TURN
WITH IT WHICH LEADS TO KWAPHUTHAZA AND CROSS ILLOVU RIVER AGAIN UNTIL YOU REACH L674 AT KWAMKONTO SUPERMARKET RETURN BACK
TO D1143 JOIN IT UP TO KWAJABULA SUPERMARKET AND TAKE LEFT STRAIGHT TO MID ILLOVO PASS ESMONT ROAD ON THE RIGHT HAND SUIDE
PASS CALTEX GARAGE ON THE RIGHT ON YOUR LEFT THERE IS MID ILLOVO POLICE STATION OPPOSITE POLICE STATION THERE IS SPAR
SUPERMARKET PASS THE RIVER (MSUNDUZI RIVER) GOING STRAIGHT WITH ESTON ROAD PASS D148 WHICH IS GOING STRAIGHT WITH ESTON
ROAD UNTIL YOU REACH RICHMOND ROAD WHICH IS R624 R66) TAKE RIGHT WHICH IS R624 YOU WILL FIND TANGBURG WHICH IS R603 AND PASS
D175 WHICH IS ON YOUR LEFT AND PASS GUNTREE STORE WHICH IS ON YOUR RIGHT IF YOU ARE GOING WITH KINGSBURG ROAD AND PASS
D175 WHICH IS ON YOUR RIGHT HAND SIDE GO DOWN WITH TANGSBURG YOU WILL FIND D545 WHICH IS GOING TO EMAKHOLWENI AND TURN AT THE
RING AND JOIN KINGSBURG ROAD AND CONTINUE AND TAKE RIGHT WHICH IS ROON BASS EPIGH AND
PASS L633 AT YOUR RIGHT AND ENTER WE TAKE NEW LOADS AT UMBUMBULU COURT AND WE PASS UMBUMBULU POLICE STATION PASS
SIBUSISIWE HIGH SCHOOL AND PASS P740 AT YOUR RIGHT AND PASS D983 WHICH TURNS AT YOUR RIGHT AND PASS EPIGLWENI
POLICE STATION WHICH IS AT YOUR RIGHT AND PASS FOLWE APPROVED TAXI AND RETURN.

12.3

2209WC2209WC00050589 - NHLAZUKA TO ISIPINGO THE STARTING POINT AT KWAMAKHONTO SUPERMARKET ON THE ROAD D1035 CONTINUE AND PASS THE ROAD L1116 ON THE LEFT HAND SIDE THE STARTING POINT AT KWAMARHONTO SUPERMARKET ON THE HOAD D1035 CONTINUE AND PASS THE HOAD L1116 ON THE LEFT HAND SIDE PASS MBUTHISWENI CLINIC ON THE RIGHT HAND SIDE CONTINUE AND PASS M.P.C. C. ROAD D1036 TURN LEFT WITH THIS ROAD PASS NGUBANE STORE RETURN BACK TO D1035 CONTINUE UNTIL YOU REACH D2169 TURN RIGHT WITH THIS ROAD ON YOUR RIGHT HAND SIDE STRAIGHT TO L818 TURN RIGHT AND TURN ON THE RING BACK TO D1035 AND CONTINUE, PASS ST BURNAD MISSION ON THE HAND SIDE UNTIL YOU REACH THE ROAD D1034 ON THE LEFT TURN ON THIS ROAD STRAIGHT TO NKUMANE HIGH SCHOOL AND RETURN BACK TO D1035 STRAIGHT TO T JUNCTION TURN ON THE LEFT ROAD GOING TO RICHMOND TURN RIGHT TAKE THE ROAD D733 STRAIGHT TO T JUNCTION AGAIN, GO STRAIGHT UNTIL YOU MEET D2169 AND TURN BACK TO THE T - JUNCTION TO ANOTHER T JUNCTION ON THE LEFT THERE IS ROAD GOING TO ROSEBANK AND RICHMOND TAKE RIGHT STRAIGHT TO MID ILLOVO PASS ESMONT ROAD ON THE RIGHT HAND SIDE PASS THE CALTEX GARAGE ON THE RIGHT ON YOUR LEFT THERE IS MID STRAIGHT TO MID ILLOVO PASS ESMONT ROAD ON THE RIGHT HAND SIDE PASS THE CALTEX GARAGE ON THE RIGHT ON YOUR LEFT THERE IS MID ILLOVO POLICE STATION OPPOSITE THERE IS A SPAR SUPERMARKET PASS THE RIVER ((MSUNDUZI RIVER)) GOING STRAIGHT THERE IS A ROAD ON YOUR LEFT ESTON ROAD PASS D148 WHICH IS GOING STRAIGHT WITH ESTON ROAD UNTIL YOU REACH RICHMOND ROAD WHICH IS R624 (765) TAKE RIGHT WHICH IS R624 YOU WILL YOU WILL FIND TANBURG ROAD WHICH IS R603 AND D175 WHICH IS ON YOUR LEFT AND PASS GUNTREE STORE WHICH IS ON YOUR RIGHT IF YOU ARE GOING WITH KINGSBURG ROAD AND PASS EZIMWINI AT YOUR RIGHT HAND SIDE GO DOWN WITH TANGSBURG ROAD YOU WILL FIND D545 WHICH IS GOING TO EMAKHOLWENI AND TURN RIGHT AT THE RING AND JOIN KINGSBURG ROAD AND CONTINUE AND TAKE D2174 AND PASS EPITILA H.P. SCHOOL AND PASS D2174 WHICH IS AT YOUR RIGHT AND PASS L633 AT YOUR RIGHT AND ENTER WE TAKE NEW LOADS AT UMBUMBULU COURT AND WE PASS UMBUMBULU POLICE STATION PASS SIBUSISWE HIGH SCHOOL AND PASS P740 AT YOUR RIGHT AND PASS D983 WHICH TURNS AT YOUR RIGHT AND PASS D994 WHICH IS AT YOUR RIGHT. WE LEAVE KINGSBURGH R603 AND TAKE LEFT M35 WHICH IS GOING TO ISIPINGO AND RETURN TO UMBUMBULU R603 AND PASS EFOLWENI POLICE STATION WHICH IS AT YOUR LEFT AND PASS SHELL GARAGE WHICH IS AT YOUR RIGHT AND PASS DASS SHELL GARAGE WHICH IS AT YOUR LEFT AND ENTER LEFT M35 OLD MAIN ROAD AND PASS BP GARAGE AND RAILWAY STATION IN JADWART STREET AND ENTER LEFT IN ALEXANDRA AVENUE ENTER LEFT.



LGKZNG43-2023-JAN

**REGION: ALL** 

12.4 2209WC2209WC00050592 - KWADWENGU TO ISIPINGO.

> STARTING POINT AT KWADWENGU PASS DWENGU HIGH SCHOOL ON YOUR RIGHT HAND SIDE CONTINUE AND PASS MID ILLOVO PRIMARY ON YOUR LEFT CONTINUE TO MYALUZA STORE ON YOUR RIGHT YOU WILL FIND A T JUNCTION FROM ISMONT THEN TURN LEFT TO KWAJABULA STORE TO ANOTHER T- JUNCTION THERE IS ROSEBANK AND RICHMOND AND ESTON THEN TURN RIGHT TO ESTON ROAD PASS CALTEX GARAGE ON YOUR RIGHT YOU WILL FIND MID ILLOVO POLICE STATION OPPOSITE OPPOSITE POLICE STATION THERE IS A SPAR SUPERMARKET PASS THE RIVER (MSUNDUZI RIVER) GOING STRAIGHT THERE IS A ROAD ON YOUR LEFT ESTON ROAD PASS D148 WHICH IS GOING STRAIGHT WITH ESTON ROAD UNTIL YOU REACH RICHMOND ROAD WHICH IS R624 (R56) TAKE RIGHT WHICH IS R624 YOU WILL FIND TANGSBURG ROAD WGICH IS R603 AND PASS D175 WHICH IS ON YOUR LEFT AND PASS GUNTREE STORE WHICH IS ON YOUR RIGHT IF YOU ARE GOING WITH KINGSBURG ROAD AND PASS EZIMWINI AT YOUR RIGHT HAND SIDE GO DOWN WITH TANGSBURG YOU WILL FIND D545 WHICH IS GOING TO EMAKHOLWENI AND TURN AT THE RING AND JOIN KINGSBURG ROAD AND CONTINUE AND TAKE D2174 AND PASS EPTILA H.P. SCHOOL AND PASS D2174 WHICH IS AT YOUR RIGHT AND PASS L633 AT YOUR RIGHT AND ENTER WE TAKE NEW LOADS AT UMBUMBULU COURT AND WE PASS UMBUMBULU POLICE STATION PASS D983 WHICH TURNS AT YOUR RIGHT AND PASS D994 WHICH IS AT YOUR RIGHT AND PASS AT YOUR RIGHT AND PASS D983 WHICH TURNS AT YOUR RIGHT AND PASS D994 WHICH IS AT YOUR RIGHT WIND SAT YOUR RIGHT AND PASS D995 WHICH TURNS AT YOUR RIGHT AND PASS SHALL KAZI AND PASS PASS SHELL GARAGE WHICH IS AT YOUR LEFT PASS FOLWENI LOCATION AND PASS SHELL GARAGE WHICH IS AT YOUR LEFT AND ENTER M35 WHICH LEADS TO ISIPINGO RAIL OLD MIAN ROAD AND PASS SWALKAZI AND PASS SHELL GARAGE WHICH IS AT YOUR LEFT WHERE YOU WILL FIND AN APPROVED TAXI RANK AND RETURN IN JADWART STREET AND ENTER IN ALEXANDRA STREET ENTER WITH LEFT WHERE YOU WILL FIND AN APPROVED TAXI RANK AND RETURN. STARTING POINT AT KWADWENGU PASS DWENGU HIGH SCHOOL ON YOUR RIGHT HAND SIDE CONTINUE AND PASS MID ILLOVO PRIMARY ON YOUR AND RETURN

12.5 2209WC2209WC00050593 - FROM KWAMKHONTO ISIPINGO

FROM KWAMKHONTO SUPERMARKET GO DOWN AND PASS FUNUNDU ON THE RIGHT PASS ILLOVU RIVER OR CROSS ILLOVU RIVER CONTINUE TO JOIN D1143 TURN LEFT JABULA STORE ON THE LEFT WHERE YOU WILL FIND AN APPROVED TAXI RANK PASS ESMONT ROAD ON THE RIGHT HAND SIDE PASS THE CALTEX GARAGE ON THE RIGHT ON YOUR LEFT THERE IS MID ILLOVO POLICE STATION OPPOSITE THE POLICE STATION THERE IS A SPAR SUPERMARKET PASS THE RIVER (MSUNDUZI RIVER) GOING STRAIGHT THERE IS A ROAD ON YOUR LEFT ESTON ROAD PASS D148 WHICH IS GOING STRAIGHT WITH ESTON ROAD DAYILLY OU WILL FIND TANGSBURG ROAD WHICH IS R624 (RS6) TAKE RIGHT WHICH IS R624 YOU WILL FIND TANGSBURG ROAD WHICH IS R630 AND PASS D175 WHICH IS ON YOUR LEFT AND PASS GUMTREE STORE WHICH IS ON YOUR RIGHT IF YOU ARE GOING WITH KINGSBURG ROAD AND PASS EZIMWIN AT YOUR RIGHT HAND SIDE GO DOWN WITH TANGSBURG YOU WILL FIND D545 WHICH IS GOING TO EMAKHOLWENI AND TURN AT THE RING AND JOIN KINGSBURG ROAD AND CONTINUE AND TAKE D2174 AND PASS L633 AT YOUR RIGHT AND ENTER WE TAKE NEW LOADS AT UMBUMBULU COURT AND WE PASS UMBUMBULU POLICE STATION PASS SIBUSISIWE HIGH SCHOOL AND PASS D94 WHICH IS AT YOUR RIGHT. WE LEAVE KINGSBURGH R603 AND TAKE MS5 WHICH IS GOING TO ISIPINGO AND RETURN TO UMBUMBULU R603 AND PASS EDILWENI POLICE STATION WHICH IS AT YOUR RIGHT. WE LEAVE KINGSBURGH R603 AND TAKE MS5 WHICH IS GOING TO ISIPINGO AND RETURN TO UMBUMBULU R603 AND PASS EDILWENI POLICE STATION WHICH IS AT YOUR RIGHT AND CONSTITUTE AND PASS SHELL GARAGE WHICH IS AT YOUR LEFT AND ENTER M35 WHICH LEADS TO ISIPINGO RAIL OLD MAIN ROAD AND PASS SWALUKAZI AND PASS SHELL GARAGE WHICH IS AT YOUR LEFT AND ENTER M35 WHICH LEADS TO ISIPINGO RAIL OLD MAIN ROAD AND PASS KWAMAKHUTHA ROAD M35 AND PASS BP GARAGE AND RAILWAY STATION IN JADWART STREET AND ENTER ALEXANDRA STREET ENTER LEFT WHERE YOU WILL FIND AN APPROVED TAXI RANK AND RETURN.

12.6 2209WC2209WC00050594 - ISMONT TO ISIPINGO.

> APPROVED TAXI RANK FROM ISMONT TO ISIPINGO AND RETURN ON THE ROAD D410 FIND NGCONGO STORE ON THE RIGHT ONDINI PRIMARY SCHOOL ON YOUR LEFT ISMONT HIGH ON THE RIGHT CONTINUE TO KWAJABULA ON THE LEFT YOU TO MYALUZE STORE ON YOUR RIGHT YOU WILL FIND A T-JUNCTION FROM ISMONT THEN TURN LEFT INTO KWAJABULA STORE TO ANOTHER T-JUNCTION THERE IS ROSEBANK AND RICHMOND AND ESTON THEN TURN RIGHT TO ESTON ROAD PASS CALTEX GARAGE ON YOUR RIGHT YOU WILL FIND MID ILLOVO POLICE STATION OPPOSITE POLICE STATION THERE IS A SPAR SUPERMARKET PASS THE RIVER (MSUNDUZI RIVER) GOING STRAIGHT THERE IS A ROAD ON YOUR LEFT ESTON ROAD PASS D148 WHICH IS GOING STRAIGHT WITH ESTON ROAD UNTIL YOU REACH RICHMOND ROAD WHICH IS R624 (R56) TAKE RIGHT WHICH IS R624 YOU WILL FIND TANGBURG ROAD WHICH IS R603 AND PASS D175 WHICH IS ON YOUR LEFT AND PASS GUNTREE STORE WHICH IS ON YOUR LIGHT WHICH IS R624 YOU WILL FIND TANGBURG ROAD WHICH IS R603 AND PASS D175 WHICH IS ON YOUR LEFT AND PASS GUNTREE STORE WHICH IS ON YOU RIGHT IF YOU GOING WITH KINGSBURG ROAD AND PASS EZIMWIN AT YOUR RIGHT HAND SIDE GO DOWN WITH TANGSBURG ROAD YOU WILL FIND D545 WHICH IS GOING TO EMAKHOLWENI AND TURN AT THE RING AND JOIN KINGSBURG ROAD AND CONTINUE AND TAKE D2174 AND PASS EPITILA H.P SCHOOL AND PASS D2174 WHICH IS AT YOUR RIGHT AND PASS L633 AT YOUR RIGHT AND ENTER WE TAKE NEW LOAS AT UMBUMBULU COURT AND WE PASS UMBUMBULU POLICE STATION PASS SIBUSISWE HIGH SCHOOL AND PASS P740 AT YOUR RIGHT AND PASS D893 WHICH TURN S AT YOUR RIGHT AND PASS D994 WHICH IS AT YOUR RIGHT. WE LEAVE KINGSBURGH R603 AND TAKE M35 WHICH IS GOING TO ISIPINGO AND RETURN TO UBUMBULU REGS AND PASS FOLWENI POLICE STATION WHICH IS AT YOUR RIGHT. HAD PASS ENSIBLISING AND PASS SHALLKAZI AND PASS SHELL GARAGE WHICH IS AT YOUR RIGHT AND ENTER WE TAKE MSONG TO ISIPINGO AND PASS ENSIBLISING AND PASS MALUKAZI AND PASS SHELL GARAGE WHICH IS AT YOUR RIGHT AND ENTER M35 WHICH LEADS TO ISIPINGO RAIL OLD MAIN ROAD AND PASS MALUKAZI AND PASS SHELL GARAGE WHICH IS AT YOUR RIGHT AND ENTER M35 WHICH LEADS TO ISIPINGO R APPROVED TAXI RANK FROM ISMONT TO ISIPINGO AND RETURN ON THE ROAD D410 FIND NGCONGO STORE ON THE RIGHT ONDINI PRIMARY APPROVED TAXI RANK AND RETURN BACK.



LGKZNG43-2023-JAN

**REGION: ALL** 

	Province of KwaZulu-Natal		REGION: ALL
1)	Application Number: APP0145274	2)	Gazette Number: LGKZNG43-2023-JAN
3)	Applicant: MN MBATHA ID NO. 8309206061084 Association: ESIKHAWINI TAXI ASSOCIATION	4)	Applicant Address: P O BOX 2244 EMPANGENI 3880
5)	Existing Licence Holder: NOT APPLICABLE ID NO. NOT APPLICABLE	6)	Existing Licence Holder Address: NOT APPLICABLE
7)	Type of application: NEW OPERATING LICENCE	8)	Operating Licence Number: NOTAVAILABLE
9)	Vehicle Type: MINIBUS	10)	1 X 15 (SEATED) + 0 (STANDING)
11)	Region: KING CETSHWAYO		
12.1	2207YW2207W300050647 - ESIKHAWINI TO RICHARDSBAY		
	DEPART ESIKHAWINI TAXI RANK, TURN LEFT INTO MTHOMBONI RO DOWN THE B10 (P106), PAST MADLANKALA, TURN RIGHT INTO R34 INTO BULLION BOULEVARD, THEN TURN LEFT INTO TAXI CITY RAN	(JOHN ROSS PAR	RKWAY), TURN LEFT WEST CENTRAL ARTERIAL CARRY STRAIGHT
12.2	2207YW2207W300050648 - ESIKHAWINI TO RICHARDS BAY VIA ALTO	ON	
	2. DEPART ESIKHAWINI RANK, LEFT INTO MTHOMBONI ROAD, RIGH THE B10 (P106), PAST MADLANKALA, TURN RIGHT INTO R34 (JOHN THE ROAD, OFF LOADING AT BUS STOP (MARINGINI), RETURN. STRAIGHT ACROSS ALUMINA ALLEE, OFF LOADING AT AN DOLLAR DRIVE, TURN RIGHT AND LEFT INTO BULLION BOULEVARD	ROSS PARKWAY MALGAMATED, EN	), TURN RIGHT INTO ALUMINA ÄLLEË, 100 METRES AWAY FROM NGINE GARAGE, IKHWEZI DEPORT BELL, SHELL GARAGE, ZCBF,
12.3	ROUTE.  2207YW2207W300050655 - ESIKHAWINI (MPEMBENI) TO RICHARDS I	RAV	
12.0	DEPART ESIKHAWINI TAXI RANK, TURN RIGHT INTO MTHOMBONI R MPEMBENI (LEXON TEA ROOM), TURN BACK ALONG D887, STRAIGH PARKWAY), TURN LEFT INTO WEST CENTRAL ARTERIAL, CARRY ST RICHARDSBAY, ALONG THE SAME ROUTE.	OAD, CARRY STE	0 (P106), PAST MADLANKALA, TURN RIGHT INTO R34 (JOHN ROSS
12.4	2207YW2207XJ00050650 - ESIKHAWINI TO EMPANGENI RAIL		
	DEPART ESIKHAWINI RANK, TURN LEFT INTO MTHOMBONI ROAD, C R34 (JOHN ROSS PARKWAY), STRAIGHT INTO TANNER ROAD, OFF RANK, OFF LOADING THEN TURN INTO MAIN ROAD, TURN LEFT AN STREET, THEN LEFT INTO LOT 63 TAXI RANK, TURN RIGHT INTO N2 TO EMPANGNI CIRCLE, LEFT INTO TANNER ROAD, THEN RIGHT INT MAXWELL STREET, LEFT INTO LOT 63, TAXI RANK EMPANGENI AND	LOADING AT KEN D RIGHT GRANTH 2 (NGOYA X ROAD TO B-RANK, TURN	ITUCKY, POST OFFICE, EMRICMOTORS AND TÜRN LEFT INTO B HAM HIGHWAY, BACK INTO R34, TURN RIGHT INTO MAXWELL DS) STRAIGHT I RIGHT INTO TANNER ROAD, TURN LEFT INTO R34, RIGHT INTO
12.5	2207YW2207XJ00050654 - ESIKHAWINI TO EMPANGENI LOT 63		
	DEPART ESIKHAWINI RANK, TURN LEFT INTO MTHOMBONI ROAD, S PARKWAY), STRAIGHT INTO MAIN ROAD, OFF LOADING AT SPEEDY TOTAL GARAGE, TURN RIGHT INTO MAXWELL STREET, THEN LEFT	, TURN LEFT INT	O PRESIDENT SWART AVENUE, OFF LOADING AT CENTRAL PARK,
12.6	2207YW2207XJ00050657 - ESIKHAWINI (PORT DUNFORD) TO EMPAN DEPART ESIKHAWINI RANK TO PORT DUNFORD, ALONG D537 TO K STRAIGHT TO MASONGO X ROADS, TURN LEFT INTO MDLEBE MPU MADLANKAL, TURN LEFT INTO R34 (JOHN ROSS PARKWAY), TURN I MOTORS, LEFT INTO B-RANK, BACK INTO MAIN ROAD, LEFT AND RI INTO LOT 63 TAXI RANK EMPANGNI, AND RETURN ALONG THE SAM	WAMOLI TEA RO MA, RIGHT INTO LEFT INTO TANNI IGHT INTO GRAN	MELONI (P106), CARRY STRAIGHT DOWNTHE B10 (P106), PAST ER ROAD, OFFLOADING AT KENTUCKY, POST OFFICE, EMRIC
12.7	2207YW2207YW00050661 - 1.PASSENGERS MAY BE PICKED UP AND TAXI RANK OR TAXI STOP, WHICH SHALL EXCLUDE BUS STOPS.  2.ENTRY OR RANKING ON PRIVATE PROPERTY IS NOT PERMITTED WRITTEN PERMISSION OF THE LANDLORD, A COPY OF WHICH MU SUPPLIED TO THE BOARD.  3. WITHOUT HAVING ENTERED INTO AN AGREEMENT WITH OTHER ON A COMMON ROUTE, AS CONTEMPLATED BY SECTION 88(2)(B) 22 OF 2000, THE PICKING UP OR SETTING DOWN OF PASSENGER SUCH ROUTE IS NOT PERMITTED. A COPY OF SUCH AGREEMENT SUPPLIED TO THE BOARD.  4. AT RANKS, WHETHER ON – STREET OR OFF – STREET, ONLY THE THAT CAN BE ACCOMODATED IN THE DEMARCATED AREA MAY OR RANK, EXCESS VEHICLES MUST HOLD ELSEWHERE AT DESIGNAT HOLDING AREAS.  5. RANK PERMITS OR LETTERS OF AUTHORITY MUST BE PRODUCE RESPECT OF ALL RANKS IN MUNICIPAL AREAS, IN PARTICULAR M TOWNS AND CITIES AND IN PARTICULAR INTER-PROVINCIAL DESTINATIONS.  6. THE ALLOCATION OF ANY ROUTE OR PORTION OF A ROUTE IS SIGNED FOR THE CONDITION THAT IT HAS BEEN APPROVED AND ALLOCAT GOOD FAITH AND THAT SUCH ROUTE WILL BE INVALID SHOULD IT TRANSPIRE THAT THE ROUTE OR PORTION THEREOF WILL, OR H. CAUSED CONFLICT DUE TO IT HAVING BEEN APPROVED BASED OF RESULT OF AN ERROR. IN SUCH INSTANCE THE OPERATING LICE MUST BE RETURNED TO THE BOARD OR RESULT OF AN ERROR. IN SUCH INSTANCE THE OPERATING LICE MUST BE RETURNED TO THE BOARD OR RESULT OF AN ERROR. IN SUCH INSTANCE THE OPERATING LICE MUST BE RETURNED TO THE BOARD OR RESULT OF AN ERROR. IN SUCH INSTANCE THE OPERATING LICE MUST BE COVERED BY MOTOR VEHICLE INSURANCE.	WITHOUT UST BE  OPERATORS OF ACT S ON MUST BE E TAXIS ICCUPY THE IED  D IN IAJOR  UBJECT ED IN I AS IN OR AS A	ONLY AT DESIGNATED



LGKZNG43-2023-JAN REGION: ALL

12.8 | 2207YW220B8L00179114 - ESIKHAWINI TO KWADLANGEZWA.

FROM ESIKHAWINI AND THEREAFTER TURNING INTO MTHOMBONI ROAD ACROSS THE ROBOTS AND CARRYING STRAIGHT D1567 AND STRAIGHT ACROSS P2 (NGOYE ROAD) AND STRAIGHT INTO D361 AND THERE AFTER TURNING RIGHT TO UNGOYE UNIVERSITY, KWADLANGEZWA TAXI RANK (POST OFFICE) PICKING UP PASSENGERS AT KWADLANGEZWA TAXI RANK AND RETURN ALONG THE SAME ROUTE IN RESPECT OF ETA AND THE ROUTE DEPARTING KWADLANGEZWA TAXI RANK TO POST OFFICE, MFUNDO STREET, PICK UP AND DROP OFF PASSENGERS, STRAIGHT TO CROSS ROAD R102 TO ESIKHAWINI TAXI RANK SITUATED AT MTHOMBENI ROAD DROP OFF AND PICK UP, PASSENGERS AT ESIKHAWINI TAXI RANK AND RETURN ALONG THE SAME ROUTE IN RESPECT OF KTA, THE RETURN ROUTE FOR KTA SHALL EXACTLY BE SIMILAR AS THAT OF ETA BY DEFINITION.



LGKZNG43-2023-JAN

**REGION: ALL** 

**Application Number:** APP0145930

**Applicant:** □ THANDOLWETHU KIDS TRANSPORT 3)

ID NO. 2016/344926/07 Association: NOT AVAILABLE

Existing Licence Holder: NOT APPLICABLE 5)

**ID NO.** NOT APPLICABLE

Type of application: NEW OPERATING LICENCE 7)

Vehicle Type: OTHER 9)

12.1

Region: KING CETSHWAYO 11)

2) Gazette Number: LGKZNG43-2023-JAN

4) Applicant Address: Ö BOX 101112 **MEERENSEE** 

**Existing Licence Holder Address:** NOT APPLICABLE 6)

8) Operating Licence Number: NOTAVAILABLE

1 X 0 (SEATED) 10)

KZPRERC2896745 - SCHOLARS AND THEIR PERSONAL EFFECTS:

MZINGAZI RESERVE WARD 1 TO ST FRANCIS PRE-PRIMARY SCHOOL.

STARTING POINT RESIDENCE MZINGAZI RESERVE WARD 1, PROCEED STRAIGHT ON UNNAMED GRAVEL ROAD CONTINUE TO THE MAIN ROAD / DUNE
ROUTE THEN TURN RIGHT ON UNNAMED ROAD, PROCEED STRAIGHT PASSING SITHOLINHLAHLA PRIMARY SCHOOL, ARRIVE AT HOUSE NO.15359
AND PICK UP 4 LEARNERS, CONTINUE STRAIGHT ON THE SAME ROAD AND STOP AT HOUSE NO.1362 AND PICK UP 3 LEARNERS, CONTINUE AND
PASS MAKHELENI STORE, CONTINUE TO HOUSE NO.151-L2 AND PICK UP 3 LEARNERS, HEAD STRAIGHT THEN TURN RIGHT ONTO UNNAMED ROAD,
CONTINUE STRAIGHT AND STOP AT HOUSE NO.15306 AND PICK UP 2 LEARNERS, CONTINUE STRAIGHT AND CROSS DUNE ROUTE AT THE 4-WAY
INTERSECTION CONTINUE STRAIGHT PASS WHY NOT STORE ON THE LETT, CONTINUE TO HOUSE NO.1201 AND PICK UP 2 LEARNERS, PROCEED
STRAIGHT ON THE SAME ROAD TO HOUSE NO.12005 AND PICK UP 1 LEARNER, HEAD STRAIGHT AND STOP AT HOUSE NO.12006 AND PICK UP 1
LEARNER, CONTINUE ON THE SAME ROAD TO HOUSE NO.12005 AND PICK UP 2 LEARNERS, MAKE A U-TURN AND PROCEED STRAIGHT TO DUNE
ROUTE, TURN LEFT AT THE JUNCTION AND PROCEED TOWARDS SMILE BEACH, THEN TURN RIGHT AT DUNE ROUTE AND KOLSTERTKENG JUNCTION
AND PROCEED STRAIGHT TO HOUSE NO.35 AND PICK UP 1 LEARNER, CONTINUE TO HOUSE NO.51 AND PICK UP 1 LEARNER, THEN PROCEED
STRAIGHT AND TURN LEFT AND CONTINUE STRAIGHT ON KREWILKRING ROAD, TURN RIGHT ONTO NONDI LEAP AND HEAD STRAIGHT TO HOUSE
NO.36 AND PICK UP 2 LEARNERS MAKE A U-TURN AND CONTINUE STRAIGHT AT THE ROBOT TURN LEFT ONTO ANGLERS ROD ROAD THEN TURN
ONTO KITE FISH TO PICK UP 6 LEARNERS AT COMRANT 1 CONTINUE STRAIGHT THEN TURN RIGHT ONTO KREWILKRING STREET, CONTINUE THEN
TURN LEFT ONTO GRUNTERS GULLEY ROAD THEN CONTINUE STRAIGHT THEN TURN RIGHT ONTO KREWILKRING STREET, CONTINUE THEN
TURN LEFT ONTO GRUNTERS GULLEY ROAD THEN CONTINUE STRAIGHT THEN TURN RIGHT ONTO KREWILKRING STREET, CONTINUE THEN
TURN LEFT ONTO GRUNTERS GULLEY ROAD THEN CONTINUE TO RICHARDS BAY PRIMARY SCHOOL AND DROP OF 25 LEARNERS THEN CONTINUE
STRAIGH A

I THEN PARK THE VEHICLE NEXT TO THE SCHOOL. IN THE AFTERNOON I USE THE SAME ROUTE TO PICK UP LEARNERS FROM SCHOOL AND DROP



LGKZNG43-2023-JAN

**REGION: ALL** 

<ol> <li>Application</li> </ol>	Number:	APP0147311
---------------------------------	---------	------------

3)

Applicant: MN MAPHANGA ID NO. 8406256042087 Association: NQUTHU DISTRICT PIONEERS TAXI ASSOC.

Existing Licence Holder: NW MAPHANGA ID NO. 3102095135084 5)

Gazette Number: LGKZNG43-2023-JAN 2)

**Applicant Address:** P.O BOX 436 NQUTHU 4)

6)

Existing Licence Holder Address: P.O BOX 436 NQUTHU KWAZULU-NATAL 3135

		3135
Type of application: NORMAL TRANSFER	8)	Operating Licence Number: LGKZN0203000832
Vehicle Type: MINIBUS	10)	1 X 15 (SEATED) + 0 (STANDING)
Region: UMZINYATHI		
2207GY2207GY00050412 - GRACE SUB TO NZIMANDE FROM GRACE SUB RANK, INTO AND ALONG P54, INTO R34, RIGHT INTO P25	1 AND P	ROCEED TO NZIMANDE MINE AND RETURN.
2207GY2207GY00050413 - GRACE SUB TO NZIMANDE FROM GRACE SUB RANK, INTO AND ALONG P54, INTO R34, RIGHT INTO P25	1 AND P	ROCEED TO NZIMANDE MINE AND RETURN.
2207GY2207GY00047664 - NQUTU TO QHUDENI FROM NQUTHU TAXI RANK INTO AND ALONG R68 AND AND TURN RIGHT IN ALONG THE FOWARD ROUTE IN REVERSE.	TO P16/	3 TO P32 KWABALOYI QHUDENI AND RETURN TO NQUTHU WITH
2207GY2207GY00047665 - SIBONGILE TO NQUTU FROM SIBONGILE ALONG L1993 INTO R68 AND PROCEED INTO NQUTHU TA:	XI RANK	AND RETURN.
2207GY2207GY00047666 - MABULULWANE TO NQUTU FROM MABULULWANE SUB TAXI RANK INTO AND ALONG D1297 INTO R68 AI	ND PRO	CEED TO NQUTHU TAXI RANK AND RETURN.
2207GY2207GY00047672 - ZICOLE TO NQUTU FROM KWAMBATHA TRADING STORE INTO AND ALONG D1347,RIGHT INTO I FORWARD ROUTE IN REVERSE.	P54 AND	PROCEED TO NQUTHU TAXI RANK AND RETURN ALONG THE
2207GY2207GY00047673 - ST. AUGUSTINE TO NQUTU FROM AUGUSTINE'S SCHOOL INTO AND ALONG D1361,RIGHT INTO R68 AND ROUTE IN RESERVE.	) PROCE	ED TO NQUTHU TAXI RANK AND RETURN ALONG THE FORWARD
2207GY2207GY00047674 - SILUTSHANA TO NQUTU FROM SILUTSHANA SUB RANK INTO AND ALONG R68 TO NQUTHU TAXI RAN	IK AND F	RETURN ALONG THE FORWARD ROUTE IN RESERVE
2207GY2207GY00047675 - HLATHI DAM TO NQUTU FROM HLATHI DAM SUB RANK INTO AND ALONG R68 TO NQUTHU TAXI RAN	K AND F	ETURN ALONG THE FORWARD ROUTE IN RESERVE.
2207GY2207GY00047676 - ISANDLWANA TO NQUTHU FROM ISANDLWANA SUB RANK INTO AND ALONG P58,TURN LEFT INTO R68 FORWARD ROUTE IN REVERSE.	AND PR	OCEED TO NQUTHU TAXI RANK AND RETURN ALONG THE
2207GY2207GY00047678 - NCEPHENI TO NQUTU FROM NCEPHENI SUB TAXI RANK INTO AND ALONG P58,TURN INTO R68 AN ROUTE IN RESERVE.	D PROC	EED TO NQUTHU TAXI RANK AND RETURN ALONG THE FORWARD
2207GY2207GY00050375 - MABULULWANE TO NQUTU FROM MABULULWANE SUB TAXI RANK INTO AND ALONG D1297 INTO R68 AI	ND PRO	CEED TO NQUTHU TAXI RANK AND RETURN.
2207GY2207GY00050409 - HLAZAKAZI TO NQUTHO FROM HLAZAKAZI SUB TAXI RANK INTO AND ALONG D1362, INTO R68 AND F	PROCEE	D TO NQUTHU TAXI RANK AND RETURN.
2207GY2207GY00050410 - MBOKODWENI TO NQUTU FROM MBOKODWE TO NQUTHU INTO AND ALONG L1992, INTO R68 PROCEE	ED TO NO	QUTHU TAXI RANK AND RETURN.
2207GY2207GY00050411 - GRACE SUB TO NQUTU FROM GRACE SUB RANK INTO AND ALONG P53 TO NQUTHU TAXI RANK ANI	D RETU	RN.
2207GY2207GY00050414 - GRACE SUB TO MONDLO FROM GRACE SUB RANK TO MONDLO ALONG P411 AND RETURN.		
2207GY2207GY00050417 - GRACE SUB TO KINGSLEY FROM GRACE SUB RANK TO KINGSLEY, INTO AND ALONG P54 TO BLOODRI APPROVED TAXI RANK AND RETURN.	VER, LE	FT INTO P34-2, INTO P33, LEFT INTO KINGSLEY, INTO AN
	Vehicle Type: MINIBUS Region: UMZINYATHI  2207GY2207GY00050412 - GRACE SUB TO NZIMANDE FROM GRACE SUB RANK, INTO AND ALONG P54, INTO R34, RIGHT INTO P25 2207GY2207GY00050413 - GRACE SUB TO NZIMANDE FROM GRACE SUB RANK, INTO AND ALONG P54, INTO R34, RIGHT INTO P25 2207GY2207GY00047664 - NQUTU TO OHUDENI FROM NQUTHU TAXI RANK INTO AND ALONG R68 AND AND TURN RIGHT IN ALONG THE FOWARD ROUTE IN REVERSE. 2207GY2207GY00047665 - SIBONGILE TO NQUTU FROM SIBONGILE ALONG L1993 INTO R68 AND PROCEED INTO NQUTHU TA 2207GY2207GY00047666 - MABULULWANE TO NQUTU FROM MABULULWANE SUB TAXI RANK INTO AND ALONG D1297 INTO R68 A 2207GY2207GY00047672 - ZICOLE TO NQUTU FROM KWAMBATHA TRADING STORE INTO AND ALONG D1347,RIGHT INTO FORWARD ROUTE IN REVERSE. 2207GY2207GY00047673 - ST. AUGUSTINE TO NQUTU FROM AUGUSTINE'S SCHOOL INTO AND ALONG D1361,RIGHT INTO R68 AND ROUTE IN RESERVE. 2207GY2207GY00047674 - SILUTSHANA TO NQUTU FROM BILUTSHANA SUB RANK INTO AND ALONG R68 TO NQUTHU TAXI RAN 2207GY2207GY00047675 - HLATHI DAM TO NQUTU FROM HLATHI DAM SUB RANK INTO AND ALONG R68 TO NQUTHU TAXI RAN 2207GY2207GY00047675 - HLATHI DAM TO NQUTU FROM HLATHI DAM SUB RANK INTO AND ALONG R68 TO NQUTHU TAXI RAN 2207GY2207GY00047675 - NCEPHENI TO NQUTU FROM NCEPHENI SUB TAXI RANK INTO AND ALONG P58,TURN LEFT INTO R68 FORWARD ROUTE IN REVERSE. 2207GY2207GY00047676 - ISANDLWANA TO NQUTHU FROM NCEPHENI SUB TAXI RANK INTO AND ALONG P58,TURN INTO R68 AN ROUTE IN RESERVE. 2207GY2207GY00050375 - MABULULWANE TO NQUTU FROM MBULULWANE SUB TAXI RANK INTO AND ALONG D1297 INTO R68 AN ROUTE IN RESERVE. 2207GY2207GY000504767 - NAD RAD ALONG D1297 INTO R68 AN ROUTE IN RESERVE. 2207GY2207GY00050411 - GRACE SUB TO NQUTH FROM MBOKODWE TO NQUTHU INTO AND ALONG D1362, INTO R68 AND PROM BLACKES SUB RANK INTO AND ALONG P58, TURN INTO R68 AND PROM BLACKES SUB RANK INTO AND ALONG P59, INTO R68 AND PROM BLACKES SUB RANK INTO AND ALONG P54 TO NQUTH TAXI RANK AND PROM BLACKES SUB RANK INTO AND ALONG P54 TO NQUTH TAXI RANK AND PROM GRACE SUB RANK INTO AND ALONG P54 TO NQUTH TAXI RANK	Vehicle Type: MINIBUS Region: UMZINYATHI  2207GY2207GY00050412 - GRACE SUB TO NZIMANDE FROM GRACE SUB RANK, INTO AND ALONG P54, INTO R34, RIGHT INTO P251 AND P 2207GY2207GY00050413 - GRACE SUB TO NZIMANDE FROM GRACE SUB RANK, INTO AND ALONG P54, INTO R34, RIGHT INTO P251 AND P 2207GY2207GY00050413 - GRACE SUB TO NZIMANDE FROM GRACE SUB RANK, INTO AND ALONG P54, INTO R34, RIGHT INTO P251 AND P 2207GY2207GY00047664 - NQUTU TO QHUDENI FROM NQUTHU TAXI RANK INTO AND ALONG R68 AND AND TURN RIGHT INTO P167. ALONG THE FOWARD ROUTE IN REVERSE.  2207GY2207GY00047665 - SIBONGILE TO NQUTU FROM SIBONGILE ALONG L1993 INTO R68 AND PROCEED INTO NQUTHU TAXI RANK 2207GY2207GY00047666 - MABULULWANE TO NQUTU FROM MABULULWANE SUB TAXI RANK INTO AND ALONG D1297 INTO R68 AND PROC 2207GY2207GY00047672 - ZICOLE TO NQUTU FROM KWAMBATHA TRADING STORE INTO AND ALONG D1347,RIGHT INTO P54 AND FORWARD ROUTE IN REVERSE.  2207GY2207GY00047673 - ST. AUGUSTINE TO NQUTU FROM AUGUSTINE'S SCHOOL INTO AND ALONG D1361,RIGHT INTO R68 AND PROCE ROUTE IN RESERVE.  2207GY2207GY00047675 - HLATHI DAM TO NQUTU FROM SILUTSHANA SUB RANK INTO AND ALONG R68 TO NQUTHU TAXI RANK AND R 2207GY2207GY00047675 - HLATHI DAM TO NQUTU FROM ISANDLWANA SUB RANK INTO AND ALONG R68 TO NQUTHU TAXI RANK AND R 2207GY2207GY00047675 - ISANDLWANA TO NQUTH FROM HLATHI DAM SUB RANK INTO AND ALONG R68 TO NQUTHU TAXI RANK AND R 2207GY2207GY00047678 - NCEPHENI TO NQUTU FROM NCEPHENI SUB TAXI RANK INTO AND ALONG P58,TURN INTO R68 AND PROCE ROWTE IN RESERVE.  2207GY2207GY00047678 - NCEPHENI TO NQUTU FROM MABULULWANE SUB TAXI RANK INTO AND ALONG D1362, INTO R68 AND PROCE 2207GY2207GY000509375 - MABULULWANE TO NQUTU FROM MBOKOOWE TO NQUTHU INTO AND ALONG D1362, INTO R68 AND PROCE 2207GY2207GY00050410 - MBOKODWENI TO NQUTU FROM MBOKOOWE TO NGUTHU INTO AND ALONG D1362, INTO R68 PROCEED TO NO 2207GY2207GY00050411 - GRACE SUB TO NOUTU FROM GRACE SUB RANK TO KONDOLO ALONG P53 TO NOUTHU TAXI RANK AND RETUR PROM GRACE SUB RANK TO KONDOLO ALONG P54 TO BLOODRIVER, LEI PROM GRACE SUB RANK TO KINGSL

2)

4)



#### GAZETTE

LGKZNG43-2023-JAN

**REGION: ALL** 

Application Number: APP0147326 1)

3) Applicant: JV GUMEDE ID NO. 5905100679088

Association: NTUZUMA TAXI ASSOCIATION

Existing Licence Holder: VL GUMEDE 5)

ID NO. 5505245485084

**Existing Licence Holder Address:** 6)

147 AVOCA HILLS DRIVE AVOCA HILL

147 AVOCA HILLS DRIVE DURBAN

Applicant Address:

KWA ZULU NATAL 4051

DURBAN 4051

Operating Licence Number: LGKZN1403001657 8)

Gazette Number: LGKZNG43-2023-JAN

1 X 15 (SEATED) + 0 (STANDING) 10)

Type of application: DECEASED TRANSFER Vehicle Type: MINIBUS 9)

Region: GREATER NORTH 11)

7)

12.1 2206MY2206SA00049298 - NTUZUMA TO PHOENIX (UMHLANGA)

> FROM THE STARTING POINT (ITHENDELE DRIVE TAXI RANK)NEAR KWANOZAZA SHOPPING CENTRE ALONG ANY OF THE INNER CIRCLE ROUTES 1 TO 4 WITHIN NTUZUMA TOWNSHIP ALONG ITHENDELE DRIVE LEFT INTO NTUZUMA ACCESS ROAD INTO INDUSTRIAL PARK ROAD LEFT INTO PHOENIX HIGHWAY RIGHT INTO INTO M41 LEFT INTO UMHLANGA ROCKS DRIVE INTO LIGHTHOUSE ROAD LEFT INTO TANAGER WAY RIGHT INTO LAGOON DRIVE RIGHT INTO LIGHT HOUSE ROAD LEFT INTO AN ON RAMP TO THE M4 RIGHT INTO ARGYLE ROAD LEFT INTO UMGENI ROAD LEFT INTO UMGENI ROAD AND PROCEED TO THE RANK (S) AS PER ANY OF THE ROUTES (1.1 TO 1.5) ALTERNATIVE ROUTE ALONG THE M25 LEFT INTO THE N2 RIGHT INTO THE M41 AND PROCEED AS PER THE ABOVE ROUTE.

12.2 21004R21004R00049556 - CHARTER SERVICE

FROM APPROVED TAXI RANK IN NTUZUMA TO POINTS WITHIN THE PROVINCE OF KZN ONLY. NO PICKING UP OR SETTING DOWN OF PASSENGERS EN

12.3 2206S92206MY00049300 - KWAMASHU TO NTUZUMA

FROM KWAMASHU MAIN TAXI RANK ON MALANDELA ROAD, INTO BHEJANE ROAD, LEFT INTO NYALA ROAD, INTO ITHENDELE DRIVE AND PROCEED TO THE INNER CIRCLE ROUTES WITHIN NTUZUMA AND TO THE RANK ON ITHENDELE DRIVE NEAR BHEKUZULU DRIVE.
6.1.1 ALTERNATIVE ROUTE

FROM KWAMASHU MAIN TAXI RANK ON MALANDELA ROAD, INTO BHEJANE ROAD, LEFT INTO NYALA ROAD, INTO UNDIYAZANA GROVE, INTO INGCEBO DRIVE, RIGHT INTO IBHUCU DRIVE, RIGHT INTO UMBHALANE, RIGHT INTO IHOBHE AVENUE, LEFT INTO ITHENDELE DRIVE AND PROCEED INGCEBO DRIVE, RIGHT INTO IBHUCU DRIVE, RIGHT INTO UMBHALANE, RIGHT INTO IHOBHE AVENUE, LEFT INTO ITHENDELE DRIVE AND PROCEED TO THE INNER CIRCLE ROUTES WITHIN NTUZUMA TAKE-OUT AND TO THE END POINT ON ITHENDELE DRIVE NEAR BHEKUZULU DROVE.

6.2. BESTER'S TAXI RANK TO NTUZUMA
FROM BESTER'S TAXI RANK, LEFT INTO NTUZUMA ACCESS ROAD, RIGHT INTO ITHENDELE DRIVE AND PROCEED TO ANY OF THE INNER CIRCLE
ROUTE(S) 1 TO 4 ABOVE, AND TO THE END POINT ON ITHENDELE DRIVE AND BHEKUZULU DRIVE TAXI RANK.
6.3. KWAMASHU CROSSROADS TO NTUZUMA
FROM KWAMASHU CROSSROADS TAXI RANK, LEFT INTO MALANDELA ROAD, LEFT INTO KWAMASHU HIGHWAY (M25), LEFT INTO NTUZUMA ACCESS
ROAD, RIGHT INTO ITHENDELE DRIVE AND PROCEED TO ANY OF THE INNER CIRCLE ROUTE(S) 1 TO 4 ABOVE, UNTIL THE END POINT ON ITHENDELE
INFAR BHERIUZIU IL DRIVE TAXI RANK

NEAR BHEKUZULU DRIVE TAXI RANK.

2206MY21004R00049295 - NTUZUMA TO DURBAN 12.4

FROM ITHENDELE DRIVE TAXI RANK NEAR KWANOZAZA SHOPPING CENTRE ALONG ANY OF ROUTES (S) 1 TO 4 ABOVE INTO NTUZUMA ACESS ROAD RIGHT INTO KWAMASHU HIGHWAY (M25) INTO NORTH COAST ROAD INTO UMGENI ROAD (PROCEED TO SOLDIER'S WAY AND TO SOLDIER'S WAY TAX RANK OR RIGHT INTO LEOPOLD STREET RIGHT INTO WARWICK AVENUE INTO CENTENARY ROAD AND PROCEED TO CENTENARY ROAD TAXI RANK.

FROM ITHENDELE DRIVE TAXI RANK NEAR KWANOZAZA SHOPPING CENTRE ALONG ANY OF THE INNER CIRCLE ROUTES WITHIN NTUZUMA AS PER ROUTES 1 TO 4 ABOVE INTO KWAMASHU HIGHWAY(M25) RIGHT INTO THE N2 LEFT INTO INANDA ROAD (M21) INTO SEA COW LAKE ROAD RIGHT INTO NORTH COAST ROAD AND PROCEED TO THE END POINTS AS IN 1.1 ABOVE.

FROM THE STATING POINT IN 1.1 ABOVE INTO KWAMASHU HIGHWAY (M25 RIGHT INTO THE N2 LEFT INTO INANDA ROAD (M21) OFF RAMP LEFT INTO UMGENI ROAD (M19) ALONG UMGENI ROAD AND PROCEED TO THE END POINTS AS IN 1.1

FROM THE STARTING POINT IN 1.1 ABOVE INTO KWAMASHU HIGHWAY RIGHT INTO THE N2 ALONG THE N2 LEFT INTO THE N3 ALONG THE N3 INTO OLD DUTCH ROAD (LEFT INTO CENTENARY ROAD AND PROCEED TO CENTENARY ROAD TAXI RANK OR INTO ALICE STREET RIGHT INTO SOLDIER'S WAY AND PROCEED TO SOLDIER'S WAY TAXI RANK.

FROM THE STARTING POINT IN 1.1 ABOVE INTO KWAMASHU HIGHWAY (M25) INTO NORTH COAST ROAD INTO UMGENI ROAD LEFT INTO ARGYLE ROAD RIGHT INTO BRICKHILL ROAD INTO POINT ROAD RIGHT INTO BAY TERRACE RIGHT INTO STANGER STREET LEFT INTO ORDNANCE ROAD LEFT INTO SOLDIER'S WAY RIGHT INTO QUEEN STREET RIGHT INTO FIELD STREET AND PROCEED TO SOLDIER'S WAY TAXI RANK OR INTO LEOPOLD STREET RIGHT INTO WARWICK AVENUE INTO CENTENARY ROAD AND PROCEED TO CENTENARY ROAD TAXI RANK.

2206MY2206RK00049296 - NTUZUMA TO PINETOWN 12.5

FROM THE STARTING POINT ON ITHENDELE DRIVE NEAR KWANOZAZA SHOPPING CENTRE ALONG ANY OF THE INNER CIRCLE ROUTES 1 TO 4 WITHIN NTUZUMA TOWNSHIP ALONG ITHENDELE DRIVE LEFT INTO NTUZUMA ACCEDD ROAD RIGHT INTO KWAMASHU HIGHWAY (M25) TURN RIGHT INTO HE N2 ALONG THE N2 LEFT INTO INANDA ROAD (M21) OFF RAMP RIGHT INTO UMGENI ROAD (M19) INTO ST JOHNS AVENUE RIGHT INTO OLD MAIN ROAD LEFT INTO MOODIE STREET RIGHT INTO HILL STREET AND PROCEED TO THE END POINT ON HILL STREET.

FROM THE STARTING POINT ABOVE ALONG THE ROUTES INDICATED ABOVE RIGHT INTO THE N2 ALONG THE N2 INTO THE N3 INTO THE M13 RIGHT INTO OLD MAIN ROAD RIGHT INTO MOODIE STREET RIGHT INTO HILL STREET AND PROCEED TO THE END POINT ON HILL STREET.

FROM THE STARTING POINT ABOVE ALONG THE ROUTES INDICATED ABOVE RIGHT INTO UMGENI ROAD (M19) ALONG THE M19 RIGHT INTO OTTO VOLEK ROAD LEFT INTO SHEPSTONE ROAD LEFT INTO REGENT STREET RIGHT INTO CHELSEA AVENUE LEFT INTO ESCOM ROAD RIGHT INTO OLD MAIN ROAD RIGHT INTO TRAFFORD ROAD LEFT INTO HILLCLIMB ROAD LEFT INTO KYALAMI ROAD INTO CIRCUIT ROAD LEFT INTO MALCOLM ROAD LEFT INTO ALBERT ROAD LEFT INTO ALEXANDER ROAD LEFT INTO OLD MAIN ROAD RIGHT INTO MOODIE STREET RIGHT INTO HILL STREET AND PROCEED TO THE TAXI RANK ON HILL STREET.



LGKZNG43-2023-JAN

**REGION: ALL** 

#### 12.6 2206MY2206U200049297 - NTUZUMA TO VERULAM

FROM THE STARTING POINT (ITHENDELE DRIVE TAXI RANK) NEAR KWANOZAZA SHOPPING CENTRE ALONG ANY OF THE INNER CIRCLE ROUTES WITHIN NTUZUMA TOWNSHIP ALONG ITHENDELE DRIVE LEFT INTO NTUZUMA ACCESS ROAD RIGHT INTO KWAMASHU HIGHWAY (M25) ALONG THE M25 LEFT INTO R102 PASS WHITE HOUSE SHOPPING CENTRE ALONG R102 RIGHT INTO WICK STREET LEFT INTO IRELAND STREET AND PROCEED TO AN APPROVED TAXI RANK ON IRELAND STREET.

#### ALTERNATIVE ROUTE

ALONG THE SAME ROUTE ABOVE INTO NTUZUMA ACCESS ROAD INTO INDUSTRIAL PARK ROAD LEFT INTO PHOENIX HIGHWAY LEFT INTO R102 AND PROCEED TO VERULAM AS PER THE ABOVE ROUTE.

RESTRICTION: NO PICKING UP OF PASSENGERS ON PHOENIX HIGHWAY.

#### 12.7 21004R2206MY00049299 - DURBAN TO NTUZUMA

FROM SOLDIER'S WAY TAXI RANK RIGHT INTO FIELD STREET INTO ALBERT STREET INTO UMGENI ROAD INTO NORTH COAST ROAD INTO KWAMASHU HIGHWAY (M25) LEFT INTO NTUZUMA ACCESS ROAD ALONG NTUZUMA ACCESS ROAD RIGHT INTO ITHENDELE DRIVE AND PROCEED TO NTUZUMA ALONG ANY OF THE INNER CIRLE ROUTES WITHIN NTUZUMA.

FROM CENTENARY ROAD TAXI RANK RIGHT INTO MARKET ROAD LEFT INTO ALICE STREET LEFT INTO ALBERT STREET INTO UMGENI ROAD INTO NORTH COAST ROAD INTO KWAMASHU HIGHWAY (M25) AND PROCEED TO THE END POINT ALONG ROUTES IN 5.1 ABOVE.

FROM SOLDIER'S WAY TAXI RANK RIGHT INTO FIELD STREET LEFT INTO LEOPOLD STREET INTO CANONGATE ROAD OR FROM CENTENARY ROAD TAXI RANK RIGHT INTO MARKET ROAD RIGHT INTO LEOPOLD STREET INTO CANONGATE ROAD INTO THE WESTERN FREEWAY (N3) INTO THE N2 LEFT INTO KWAMASHU HIGHWAY (M25) AND PROCEED TO THE END POINT ALONG ROUTES IN 5.1 ABOVE.

2)

4)



#### GAZETTE

LGKZNG43-2023-JAN

**REGION: ALL** 

Gazette Number: LGKZNG43-2023-JAN

Application Number: APP0147327 1)

3) Applicant: JM GUMEDE

ID NO. 7706195519082 Association: NTUZUMA TAXI ASSOCIATION

Existing Licence Holder: VL GUMEDE 5)

ID NO. 5505245485084

**Existing Licence Holder Address:** 6)

147 AVOCA HILLS DRIVE AVOCA HILLS **NEWLANDS EAST** 

147 AVOCA HILLS DRIVE DURBAN

Applicant Address:

KWA ZULU NATAL

4051

4051

Operating Licence Number: LGKZN1403000502 8)

1 X 15 (SEATED) + 0 (STANDING) 10)

Type of application: DECEASED TRANSFER 7)

Vehicle Type: MINIBUS 9) Region: GREATER NORTH

11)

2206MY2206SA00049298 - NTUZUMA TO PHOENIX (UMHLANGA) 12.1

FROM THE STARTING POINT (ITHENDELE DRIVE TAXI RANK)NEAR KWANOZAZA SHOPPING CENTRE ALONG ANY OF THE INNER CIRCLE ROUTES 1 TO 4 WITHIN NTUZUMA TOWNSHIP ALONG ITHENDELE DRIVE LEFT INTO NTUZUMA ACCESS ROAD INTO INDUSTRIAL PARK ROAD LEFT INTO PHOENIX HIGHWAY RIGHT INTO INTO M41 LEFT INTO UMHLANGA ROCKS DRIVE INTO LIGHTHOUSE ROAD LEFT INTO TANAGER WAY RIGHT INTO LAGOON DRIVE RIGHT INTO LIGHT HOUSE ROAD LEFT INTO WIGENI ROAD LEFT INTO WIGENI ROAD LEFT INTO UMGENI ROAD LEFT INTO UMGENI ROAD LEFT INTO UMGENI ROAD LEFT INTO THE RANK (S) AS PER ANY OF THE ROUTES (1.1 TO 1.5) ALTERNATIVE ROUTE ALONG THE M25 LEFT INTO THE N2 RIGHT INTO THE M41 AND PROCEED AS PER THE ABOVE ROUTE.

12.2 2206S92206MY00049300 - KWAMASHU TO NTUZUMA

FROM KWAMASHU MAIN TAXI RANK ON MALANDELA ROAD, INTO BHEJANE ROAD, LEFT INTO NYALA ROAD, INTO ITHENDELE DRIVE AND PROCEED TO THE INNER CIRCLE ROUTES WITHIN NTUZUMA AND TO THE RANK ON ITHENDELE DRIVE NEAR BHEKUZULU DRIVE.
6.1.1 ALTERNATIVE ROUTE
FROM KWAMASHU MAIN TAXI RANK ON MALANDELA ROAD, INTO BHEJANE ROAD, LEFT INTO NYALA ROAD, INTO UNDIYAZANA GROVE, INTO INGCEBO DRIVE, RIGHT INTO IBHUCU DRIVE, RIGHT INTO UMBHALANE, RIGHT INTO IHOBHE AVENUE, LEFT INTO ITHENDELE DRIVE AND PROCEED TO THE INNER CIRCLE ROUTES WITHIN NTUZUMA TAKE-OUT AND TO THE END POINT ON ITHENDELE DRIVE NEAR BHEKUZULU DROVE.

10 THE INNER CHCLE HOUTES WITHIN NTOZUMA TARE-OUT AND TO THE END POINT ON THENDELE DRIVE NEAR BHEROZULO DROVE.
6.2. BESTER'S TAXI RANK TO NTUZUMA
FROM BESTER'S TAXI RANK, LEFT INTO NTUZUMA ACCESS ROAD, RIGHT INTO ITHENDELE DRIVE AND PROCEED TO ANY OF THE INNER CIRCLE
ROUTE(S) 1 TO 4 ABOVE, AND TO THE END POINT ON ITHENDELE DRIVE AND BHEKUZULU DRIVE TAXI RANK.
6.3. KWAMASHU CROSSROADS TO NTUZUMA
FROM KWAMASHU CROSSROADS TAXI RANK, LEFT INTO MALANDELA ROAD, LEFT INTO KWAMASHU HIGHWAY (M25), LEFT INTO NTUZUMA ACCESS
ROAD, RIGHT INTO ITHENDELE DRIVE AND PROCEED TO ANY OF THE INNER CIRCLE ROUTE(S) 1 TO 4 ABOVE, UNTIL THE END POINT ON ITHENDELE
NEAR BHEKUZULU DRIVE TAXI RANK.

12.3

2206MY21004R00049295 - NTUZUMA TO DURBAN
FROM ITHENDELE DRIVE TAXI RANK NEAR KWANOZAZA SHOPPING CENTRE ALONG ANY OF ROUTES (S) 1 TO 4 ABOVE INTO NTUZUMA ACESS ROAD
RIGHT INTO KWAMASHU HIGHWAY (M25) INTO NORTH COAST ROAD INTO UMGENI ROAD (PROCEED TO SOLDIER'S WAY AND TO SOLDIER'S WAY TAXI
RANK OR RIGHT INTO LEOPOLD STREET RIGHT INTO WARWICK AVENUE INTO CENTENARY ROAD AND PROCEED TO CENTENARY ROAD TAXI RANK.

FROM ITHENDELE DRIVE TAXI RANK NEAR KWANOZAZA SHOPPING CENTRE ALONG ANY OF THE INNER CIRCLE ROUTES WITHIN NTUZUMA AS PER ROUTES 1 TO 4 ABOVE INTO KWAMASHU HIGHWAY(M25) RIGHT INTO THE N2 LEFT INTO INANDA ROAD (M21) INTO SEA COW LAKE ROAD RIGHT INTO NORTH COAST ROAD AND PROCEED TO THE END POINTS AS IN 1.1 ABOVE.

FROM THE STATING POINT IN 1.1 ABOVE INTO KWAMASHU HIGHWAY (M25 RIGHT INTO THE N2 LEFT INTO INANDA ROAD (M21) OFF RAMP LEFT INTO UMGENI ROAD (M19) ALONG UMGENI ROAD AND PROCEED TO THE END POINTS AS IN 1.1

FROM THE STARTING POINT IN 1.1 ABOVE INTO KWAMASHU HIGHWAY RIGHT INTO THE N2 ALONG THE N2 LEFT INTO THE N3 ALONG THE N3 INTO OLD DUTCH ROAD (LEFT INTO CENTENARY ROAD AND PROCEED TO CENTENARY ROAD TAXI RANK OR INTO ALICE STREET RIGHT INTO SOLDIER'S WAY AND PROCEED TO SOLDIER'S WAY TAXI RANK.

FROM THE STARTING POINT IN 1.1 ABOVE INTO KWAMASHU HIGHWAY (M25) INTO NORTH COAST ROAD INTO UMGENI ROAD LEFT INTO ARGYLE ROAD RIGHT INTO BRICKHILL ROAD INTO POINT ROAD RIGHT INTO BAY TERRACE RIGHT INTO STANGER STREET LEFT INTO ORDNANCE ROAD LEFT INTO SOLDIER'S WAY RIGHT INTO QUEEN STREET RIGHT INTO FIELD STREET AND PROCEED TO SOLDIER'S WAY TAXI RANK OR INTO LEOPOLD STREET RIGHT INTO WARWICK AVENUE INTO CENTENARY ROAD AND PROCEED TO CENTENARY ROAD TAXI RANK.

12.4 2206MY2206RK00049296 - NTUZUMA TO PINETOWN

> FROM THE STARTING POINT ON ITHENDELE DRIVE NEAR KWANOZAZA SHOPPING CENTRE ALONG ANY OF THE INNER CIRCLE ROUTES 1 TO 4 WITHIN NTUZUMA TOWNSHIP ALONG ITHENDELE DRIVE LEFT INTO NTUZUMA ACCEDD ROAD RIGHT INTO KWAMASHU HIGHWAY (M25) TURN RIGHT INTO THE N2 ALONG THE N2 LEFT INTO INANDA ROAD (M21) OFF RAMP RIGHT INTO UMGENI ROAD (M19) INTO ST JOHNS AVENUE RIGHT INTO OLD MAIN ROAD LEFT INTO MOODIE STREET RIGHT INTO HILL STREET AND PROCEED TO THE END POINT ON HILL STREET.

> FROM THE STARTING POINT ABOVE ALONG THE ROUTES INDICATED ABOVE RIGHT INTO THE N2 ALONG THE N2 INTO THE N3 INTO THE M13 RIGHT INTO OLD MAIN ROAD RIGHT INTO MOODIE STREET RIGHT INTO HILL STREET AND PROCEED TO THE END POINT ON HILL STREET.

ANU
FROM THE STARTING POINT ABOVE ALONG THE ROUTES INDICATED ABOVE RIGHT INTO UMGENI ROAD (M19) ALONG THE M19 RIGHT INTO OTTO
VOLEK ROAD LEFT INTO SHEPSTONE ROAD LEFT INTO REGENT STREET RIGHT INTO CHELSEA AVENUE LEFT INTO CHELSEA AVENUE LEFT INTO
ESCOM ROAD RIGHT INTO OLD MAIN ROAD RIGHT INTO TRAFFORD ROAD LEFT INTO HILLCLIMB ROAD LEFT INTO KYALAMI ROAD INTO CIRCUIT ROAD
LEFT INTO MALCOLM ROAD LEFT INTO ALBERT ROAD LEFT INTO ALEXANDER ROAD LEFT INTO OLD MAIN ROAD RIGHT INTO MOODIE STREET RIGHT
INTO HILL STREET AND PROCEED TO THE TAXI RANK ON HILL STREET.

12.5 2206MY2206U200049297 - NTUZUMA TO VERULAM

> FROM THE STARTING POINT (ITHENDELE DRIVE TAXI RANK) NEAR KWANOZAZA SHOPPING CENTRE ALONG ANY OF THE INNER CIRCLE ROUTES WITHIN NTUZUMA TOWNSHIP ALONG ITHENDELE DRIVE LEFT INTO NTUZUMA ACCESS ROAD RIGHT INTO KWAMASHU HIGHWAY (M25) ALONG THE M25 LEFT INTO R102 PASS WHITE HOUSE SHOPPING CENTRE ALONG R102 RIGHT INTO WICK STREET LEFT INTO IRELAND STREET AND PROCEED TO AN APPROVED TAXI BANK ON IREI AND STREET

ALTERNATIVE ROUTE ALONG THE SAME ROUTE ABOVE INTO NTUZUMA ACCESS ROAD INTO INDUSTRIAL PARK ROAD LEFT INTO PHOENIX HIGHWAY LEFT INTO R102 AND

PROCEED TO VERULAM AS PER THE ABOVE ROUTE.

RESTRICTION: NO PICKING UP OF PASSENGERS ON PHOENIX HIGHWAY.



LGKZNG43-2023-JAN

**REGION: ALL** 

12.6 21004R2206MY00049299 - DURBAN TO NTUZUMA

FROM SOLDIER'S WAY TAXI RANK RIGHT INTO FIELD STREET INTO ALBERT STREET INTO UMGENI ROAD INTO NORTH COAST ROAD INTO KWAMASHU HIGHWAY (M25) LEFT INTO NTUZUMA ACCESS ROAD ALONG NTUZUMA ACCESS ROAD RIGHT INTO ITHENDELE DRIVE AND PROCEED TO NTUZUMA ALONG ANY OF THE INNER CIRLE ROUTES WITHIN NTUZUMA.

FROM CENTENARY ROAD TAXI RANK RIGHT INTO MARKET ROAD LEFT INTO ALICE STREET LEFT INTO ALBERT STREET INTO UMGENI ROAD INTO NORTH COAST ROAD INTO KWAMASHU HIGHWAY (M25) AND PROCEED TO THE END POINT ALONG ROUTES IN 5.1 ABOVE.

FROM SOLDIER'S WAY TAXI RANK RIGHT INTO FIELD STREET LEFT INTO LEOPOLD STREET INTO CANONGATE ROAD OR FROM CENTENARY ROAD TAXI RANK RIGHT INTO MARKET ROAD RIGHT INTO LEOPOLD STREET INTO CANONGATE ROAD INTO THE WESTERN FREEWAY (N3) INTO THE N2 LEFT INTO KWAMASHU HIGHWAY (M25) AND PROCEED TO THE END POINT ALONG ROUTES IN 5.1 ABOVE.



LGKZNG43-2023-JAN

**REGION: ALL** 

**Application Number:** APP0147648

Applicant: F SABELA 3) ID NO. 4706245278088 Association: NOT AVAILABLE

**Existing Licence Holder:** NOT APPLICABLE **ID NO.** NOT APPLICABLE 5)

Type of application: NEW OPERATING LICENCE 7)

Vehicle Type: OTHER 9)

12.1

Region: ETHEKWENI AND ILEMBE 11)

2) Gazette Number: LGKZNG43-2023-JAN

**Applicant Address:** 4) 796 MLABA VILLAGE HAMMARSDALE

Existing Licence Holder Address: NOT APPLICABLE 6)

Operating Licence Number: NOTAVAILABLE 8)

1 X 15 (SEATED) + 0 (STANDING) 10)

KZPRERC2893413 - SCHOLARS AND THEIR PERSONAL EFFECTS:
HOUSE NO.796 MLABA VILLAGE TO VUKUZIPHATHE SCHOOL
STARTING FROM HOUSE NO.796 MLABA VILLAGE BY 05:30AM I TURN LEFT TO HOUSE NO.2312 TO PICK (5) CHILDREN I TURN LEFT DRIVING TO HOUSE NO.759 TO PICK (5) CHILDREN, I DRIVE AND TURN RIGHT TO PICK UP (4) CHILDREN FROM HOUSE NO.501, WHEN I FINISH, I DRIVE TO THE LEFT TO JOIN THE MAIN ROAD AND TURN RIGHT TO JOIN NDABEZITHA ROAD THAT TAKES US STRAIGHT TO VUKUZIPHATHE SCHOOL, I DROP THEM AT THE SCHOOL GROUND AND PARK UNTIL 02:30PM. I PICK THEM AND TAKE THEM BACK TO THEIR HOMESTEAD USING THE SAME ROUTE AS I DID IN THE MORNING. I FINISH DROPPING THEM OFF BY THEIR HOME GATES BY 04:30PM.



LGKZNG43-2023-JAN

**REGION: ALL** 

Application Number: APP0147717 1)

Applicant: NG NDLOVU 3)

ID NO. 9202115670088

Association: ZAMUKULUNGISA-NDWEDWE TAXI OWNERS ASS.

Existing Licence Holder: SL NDLOVU 5)

ID NO. 5408145656088

Gazette Number: LGKZNG43-2023-JAN 2)

4) Applicant Address: MTHEMBENI AREA **NDWEDWE** 

**Existing Licence Holder Address:** 6) MADLOKOVU HP SCHOOL PO BOX NDWEDWE

KZN **KWA-ZULU NATAL** 

4340 Operating Licence Number: LKNKZN0120249

Type of application: DECEASED TRANSFER AND NEW OPERATING 7)

LICENCE

11)

9) Vehicle Type: MINIBUS TAXI Region: GREATER NORTH

10)

1 X 9-16 (SEATED) + 0 (STANDING)

12.1 2206U22206U200047627 - VERULAM - NDWEDWE MISSION

> FROM IRELAND STREET TAXI RANK PROCEED TO ROBOT, TURN RIGHT INTO MOSS STREET, AT THE FOURWAY STOP TURN RIGHT INTO SHALIMAR ROAD, TURN LEFT AT CEMETARY ROAD, TURN LEFT AT P100, PASS CANELANDS, COTTONLANDS, NDWEDWE COURT, NDWEDWE TAXI RANK, TURN LEFT D1514, TURN AROUND AT D1570 AND RETURN TO VERLAM ON THE SAME ROUTE. OR

8)

FROM IRELAND STREET TAXI RANK PROCEED TOWARDS BP GARAGE, TURN RIGHT INTO INANDA ROAD, TURN RIGHT INTO R102, TURN LEFT AT P100, PASS CANELANDS, COTTONLANDS, NDWEDWE COURT, NDWEDWE TAXI RANK, TURN LEFT D1514, TURN AROUND AT D1570, AND RETURN TO VERULAM TAXI RANK ON THE SAME ROUTE.

12.2 2206U22206LS00047628 - NDWEDWE TO DURBAN

> FROM NDWEDWE MISSION ON D1514, TURN RIGHT INTO P100, PROCEED STRAIGHT, PASS NDWEDWE TAXI RANK, NDWEDWE COURT, COTTONLANDS, CANELANDS, TURN RIGHT INTO CEMETARY ROAD BECOMING SHALIMAR ROAD, TURN LEFT, PASS MOSS STREET, TURN LEFT INTO IRELAND STREET, TURN AROUND AT THE RANK AND PROCEED STRAIGHT ON IRELAND STREET, TURN RIGHT INTO INANDA ROAD, TURN LEFT R102, JOINING M41 EITHER TURN LEFT INTO NZ SOUTHBOUND, LEFT NORTH COAST ROAD BECOMING UMGENI ROAD, TURN RIGHT LEOPOLD STREET, TURN LEFT INTO NZ SOUTHBOUND, LEFT NORTH COAST ROAD BECOMING UMGENI ROAD, TURN RIGHT LEOPOLD STREET, TURN LEFT GREY STREET, TURN RIGHT PRINCE EDWARD STREET AND RANK ALTERNATIVE

> ALTERNATIVE
> FROM M41, TURN LEFT M4, JOINING STANGER STREET, TURN RIGHT INTO ORDINANCE ROAD, TURN LEFT INTO GREY STREET, TURN RIGHT INTO
> PRINCE EDWARD STREET AND RANK3.2.FROM NDWEDWE MISSION ON D1514, TURN LEFT P100, PROCEED STRAIGHT TO NDWEDWE TAXI RANK,
> NDWEDWE COURT, COTTONLANDS, CANELANDS, TURN RIGHT INTO CEMETARY ROAD BECOMING SHALIMAR ROAD, TURN LEFT INTO MOSS STREET,
> TURN LEFT INTO IRELAND STREET, TURN AROUND AT THE RANK AND PROCEED STRAIGHT ON IRELAND STREET, JOINING OLD MAIN ROAD (M27),
> RIGHT M4 AND FROM M4 SAME AS 3.1.

2206U22206U200047633 - VERULAM TO MORELAND 12.3

2206U2206U220047633 - VEHULAM TO MOHELAND FROM 16 MOHELAND FROM IRELAND STREET TAX PANK PROCEED TO ROBOT AT MOSS STREET, TURN RIGHT INTO MOSS STREET, AT FOUR WAY STOP, TURN RIGHT INTO SHALIMAR ROAD JOINING CEMETARY ROAD, TURN RIGHT P100, STRAIGHT TO JOIN WICK STREET (P99), PASSING BARRS FLAT, UMDLOTI SCHOOL, TURN AROUND AT D575 AND RETURN TO VERULAM TAXI RANK ON THE SAME ROUTE. FROM IRELAND STREET TAXI RANK PROCEED STRAIGHT TO BP GARAGE, TURN RIGHT INTO INANDA ROAD, TURN RIGHT INTO R102, TURN RIGHT INTO WICK STREET (P99), PASSING BARRS FLAT, UMDLOTI SCHOOL, TURN AROUND AT D575 AND RETURN TO VERULAM TAXI RANK ON THE SAME

ROUTE

12.4

2206U22206U220047635 - VERULAM TO COTTONLANDS
FROM IRELAND STREET TAXI RANK PROCEED TO THE ROBOT AT MOSS STREET, TURN RIGHT INTO MOSS STREET, AT FOUR WAY STOP TURN RIGHT
INTO SHALIMAR ROAD, TURN LEFT INTO CEMETARY ROAD, TURN LEFT P100, TURN LEFT 1368 AND RETURN TO VERULAM TAXI RANK ON THE SAME
ROUTEFROM IRELAND STREET TAXI RANK PROCEED STRAIGHT TO BY GARAGE, TURN RIGHT INTO INANDA ROAD, TURN RIGHT R102, TURN LEFT
P100, TURN LEFT L368 AND RETURN TO VERULAM TAXI RANK ON THE SAME ROUTE.

12.5

2206U22206U200047639 - VERULAM TO NDWEDWE / INTAPHUKA / SMAMANE
FROM IRELAND STREET TAXI RANK PROCEED TO ROBOT AT MOSS STREET, TURN RIGHT INTO MOSS STREET, AT FOUR WAY STOP TURN RIGHT INTO
SHALIMAR ROAD, TURN LEFT INTO CEMETARY ROAD, TURN LEFT PIOD, TURN LEFT EITHER AT D 1601, D 1574 (ANOTHER LEFT AT D 1600) AND D1600
TO JOIN D1515, TURN RIGHT INTO P713, TURN LEFT P100, TURN AROUND AT THE NDWEDWE TAXI RANK ON P100, PROCEED ON P100 AND TURN
RIGHT INTO CEMETARY ROAD, JOINING SHALIMAR ROAD, TURN LEFT INTO MOSS STREET, TURN LEFT INTO IRELAND STREET AND RANK AT THE VERULAM TAXI RANK

VENUEUM TAXI FAMIL.
FROM IRELAND STREET TAXI RANK PROCEED STRAIGHT UP TO BP GARAGE, TURN RIGHT INTO INANDA ROAD, TURN RIGHT R102, TURN LEFT P100, TURN LEFT EITHER AT D1601, D1574, ANOTHER LEFT AT D1600 AND D1600 TO JOIN D1515, TURN RIGHT P713, TURN AROUND AT THE NDWEDWE TAXI RANK ON P100, PROCEED ON P100 AND TURN RIGHT R102, TURN LEFT INTO INANDA ROAD, TURN LEFT INTO IRELAND STREET TAXI RANK AND RANK AT THE VERULAM TAXI RANK

2)



# **GAZETTE**

LGKZNG43-2023-JAN

**REGION: ALL** 

Application Number: APP0147788

Applicant: SN LEMBETHE ID NO. 9404085739089
Association: NOT AVAILABLE 3)

**Existing Licence Holder:** NOT APPLICABLE **ID NO.** NOT APPLICABLE 5)

Type of application: NEW OPERATING LICENCE 7)

Vehicle Type: METERED TAXI 9) Region: KING CETSHWAYO 11)

4)

Gazette Number: LGKZNG43-2023-JAN

**Applicant Address:** PO BOX 1606 ESIKHAWINI

Existing Licence Holder Address: NOT APPLICABLE 6)

Operating Licence Number: NOTAVAILABLE 8)

1 X 0-8 (SEATED) + 0 (STANDING) 10)

KZPRERC2896941 - FROM MANDLANZINI RESERVE STAND NO: 13272 IN RICHARDS BAY TO DIFFERENT DESTINATIONS WITHIN 50KM AND RETURN. 12.1

2)



GAZETTE

LGKZNG43-2023-JAN

**REGION: ALL** 

Application Number: APP0148043

Applicant: ☐ ZIPHE SUPPLIERS 3) ID NO. 2004/059554/23 Association: NOT AVAILABLE

5)

**ID NO.** NOT APPLICABLE

Type of application: NEW OPERATING LICENCE 7)

Vehicle Type: OTHER 9) Region: KING CETSHWAYO 11)

Existing Licence Holder: NOT APPLICABLE

4) Applicant Address:

Gazette Number: LGKZNG43-2023-JAN

**ESIKHAWINI** 

**Existing Licence Holder Address:** NOT APPLICABLE 6)

8) Operating Licence Number: NOTAVAILABLE

1 X 0 (SEATED) 10)

12.1

KZPRERC2896892 - SCHOLARS AND THEIR PERSONAL EFFECTS:
3151 UHLUNGUHLUNGU STREET TO BEST BUDDIES DAYCARE
FROM 3151 UHLUNGUHLUNGU STREET WITH 2 LEARNERS, CONTINUE WEST THEN TURN LEFT ONTO UMZWILLI STREET AND THEN CONTINUE
STRAIGHT THEN TURN RIGHT ONTO INTOKOZO STREET AND PASS IKHANDLELA SECONDARY SCHOOL, AT THE ROBOTS TURN RIGHT ONTO MDLEBE
MPUMA ROAD THEN CONTINUE STRAIGHT, TURN LEFT ON D1597, PROCEED STRAIGHT, TURN LEFT ON UNNAMED ROAD AND PICK UP 1- LEARNER AT
MADELA RESIDENCE, PROCEED STRAIGHT AND PICK UP 5 LEARNERS AT GWABE RESIDENCE, THEN U-TURN TO P537, TURN LEFT, PROCEED
STRAIGHT PASS MAHLAKAZA GARDENS CONTINUE STRAIGHT, TURN RIGHT ONTO UNNAMED ROAD AND PICK UP 4 LEARNERS AT MTHIYANE
RESIDENCE PROCEED TO KWACEBEKHULU RESIDENCE AND PICK UP 1 LEARNER, PROCEED STRAIGHT TO HLABISA RESIDENCE AND PICK UP 2
LEARNERS, MAKE A U-TURN TO P537, TURN RIGHT AND PROCEED STRAIGHT, PASS AMANDOSI PRIMARY SCHOOL AT THE 4 WAY STOP, TURN RIGHT
AND PROCEED STRAIGHT, TURN LEFT ONTO MDLEBE MPUMA ROAD CONTINUE STRAIGHT, THEN TURN RIGHT ONTO MTHOMBOTHI STREET
CONTINUE STRAIGHT PASS ESIKHALENI MALL AND CONTINUE ONTO P535 ROAD, TURN RIGHT ONTO THE N2 RAMP TO EMPANGENI, MERGE ONTO N2
THEN CONTINUE STRAIGHT THEN TURN RIGHT ONTO PAUL AVENUE AND THEN TURN RIGHT ONTO STANDISH LESTER ROAD, CONTINUE STRAIGHT THEN TURN RIGHT ONTO DONN ROSS HIGHWAY /R34 ROAD
CONTINUE STRAIGHT THEN TURN RIGHT ONTO PAUL AVENUE AND THEN TURN RIGHT ONTO STANDISH LESTER ROAD, CONTINUE STRAIGHT THEN TURN LEFT ONTO LOUIS BOTHA AVENUE AND CONTINUE THEN TURN LEFT ONTO GRYSBOK ROAD, CONTINUE AND STOP AT 10 GRYSBOK ROAD,
THEM AT THEIR HOMES IN THE AFTERNOON. THEM AT THEIR HOMES IN THE AFTERNOON.



LGKZNG43-2023-JAN

**REGION: ALL** 

1)	Application Number: APP0148348	2)	Gazette Number: LGKZNG43-2023-JAN
3)	Applicant: SS MBATHA ID NO. 8504295513082 Association: ESIKHAWINI TAXI ASSOCIATION	4)	Applicant Address: PO BOX 803 ESIKHAWINI 3887
5)	Existing Licence Holder: TE MBATHA ID NO. 3205265154080	6)	Existing Licence Holder Address: P O BOX 803 ESIKHAWINI KWA-ZULU NATAL 3887
7)	Type of application: DECEASED TRANSFER	8)	Operating Licence Number: LGKZN0703001304
9)	Vehicle Type: MINIBUS	10)	1 X 15 (SEATED) + 0 (STANDING)
11)	Region: KING CETSHWAYO		
12.1	2207YW2207W300050655 - ESIKHAWINI (MPEMBENI) TO RICHARDS BAY	,	
	DEPART ESIKHAWINI TAXI RANK, TURN RIGHT INTO MTHOMBONI ROAD, C MPEMBENI (LEXON TEA ROOM), TURN BACK ALONG D887, STRAIGHT DOV PARKWAY), TURN LEFT INTO WEST CENTRAL ARTERIAL, CARRY STRAIGH RICHARDSBAY, ALONG THE SAME ROUTE.	VN THE B	10 (P106), PAST MADLANKALA, TURN RIGHT INTO R34 (JOHN ROSS
12.2	2207YW2207W300050647 - ESIKHAWINI TO RICHARDSBAY		
	DEPART ESIKHAWINI TAXI RANK, TURN LEFT INTO MTHOMBONI ROAD, RI DOWN THE B10 (P106), PAST MADLANKALA, TURN RIGHT INTO R34 (JOHN INTO BULLION BOULEVARD, THEN TURN LEFT INTO TAXI CITY RANK RICH	<b>ROSS PA</b>	RKWAY), TURN LEFT WEST CENTRAL ARTERIAL CARRY STRAIGHT
12.3	2207YW2207XJ00050654 - ESIKHAWINI TO EMPANGENI LOT 63		
	DEPART ESIKHAWINI RANK, TURN LEFT INTO MTHOMBONI ROAD, STRAIG PARKWAY), STRAIGHT INTO MAIN ROAD, OFF LOADING AT SPEEDY, TURN TOTAL GARAGE, TURN RIGHT INTO MAXWELL STREET, THEN LEFT INTO L	LEFT IN	O PRESIDENT SWART AVENUE, OFF LOADING AT CENTRAL PARK,
12.4	2207YW2207W300050648 - ESIKHAWINI TO RICHARDS BAY VIA ALTON		
	2. DEPART ESIKHAWINI RANK, LEFT INTO MTHOMBONI ROAD, RIGHT INTO MDLEBE MPUMA (EAST), INTO MELONI (P106), CARRY ON STRAIGHT DOWN THE B10 (P106), PAST MADLANKALA, TURN RIGHT INTO R34 (JOHN ROSS PARKWAY), TURN RIGHT INTO ALUMINA ALLEE, 100 METRES AWAY FROM THE ROAD, OFF LOADING AT BUS STOP (MARINGINI), RETURN. STRAIGHT ACROSS ALUMINA ALLEE, OFF LOADING AT AMALGAMATED, ENGINE GARAGE, IKHWEZI DEPORT BELL, SHELL GARAGE, ZCBF, DOLLAR DRIVE, TURN RIGHT AND LEFT INTO BULLION BOULEVARD AND TURN LEFT INTO TAXI RANK RICHARDSBAY, AND RETURN ALONG THE SAME ROUTE.		
12.5	2207YW2207XJ00050650 - ESIKHAWINI TO EMPANGENI RAIL		
	DEPART ESIKHAWINI RANK, TURN LEFT INTO MTHOMBONI ROAD, CARRY R34 (JOHN ROSS PARKWAY), STRAIGHT INTO TANNER ROAD, OFF LOADIR RANK, OFF LOADING THEN TURN INTO MAIN ROAD, TURN LEFT AND RIGH STREET, THEN LEFT INTO LOT 63 TAXI RANK, TURN RIGHT INTO N2 (NGO' TO EMPANGNI CIRCLE, LEFT INTO TANNER ROAD, THEN RIGHT INTO B-RA MAXWELL STREET, LEFT INTO LOT 63, TAXI RANK EMPANGENI AND RETU	NG AT KEI IT GRANT YA X ROA ANK, TURI	NTUCKY, POST OFFICE, EMRICMOTORS AND TÜRN LEFT INTO B HAM HIGHWAY, BACK INTO R34, TURN RIGHT INTO MAXWELL DS) STRAIGHT N RIGHT INTO TANNER ROAD, TURN LEFT INTO R34, RIGHT INTO
12.6	2207YW2207XJ00050657 - ESIKHAWINI (PORT DUNFORD) TO EMPANGENI		
	DEPART ESIKHAWINI RANK TO PORT DUNFORD, ALONG D537 TO KWAMO STRAIGHT TO MASONGO X ROADS, TURN LEFT INTO MDLEBE MPUMA, RI MADLANKAL, TURN LEFT INTO R34 (JOHN ROSS PARKWAY), TURN LEFT II MOTORS, LEFT INTO B-RANK, BACK INTO MAIN ROAD, LEFT AND RIGHT IN INTO LOT 63 TAXI RANK EMPANGNI, AND RETURN ALONG THE SAME ROU	GHT INTO NTO TANN ITO GRAN	MELONI (P106), CARRY STRAIGHT DOWNTHE B10 (P106), PAST IER ROAD, OFFLOADING AT KENTUCKY, POST OFFICE, EMRIC
12.7	2207YW21004R10050659 - ESIKHAWINI TO DURBAN		

DEPART ESIKHAWINI RANK, CARRY STRAIGHT INTO D1567, TURN LEFT INTO N2 FREEWAY, CARRY ON STRAIGHT AND TURN RIGHT INTO ARGYLE ROAD, TURN LEFT INTO UMGENI ROAD, TURN RIGHT INTO LEOPOLD STREET, OFF LOADING AT DURBAN STATION, CARRY STRAIGHT TO MARKET STREET, OFF LOADING AT BEREA NEW MARKET DURBAN, RETURN ALONG THE SAME ROUTE.



LGKZNG43-2023-JAN

**REGION: ALL** 

12.8

2207YW2207YW00050661 - 1.PASSENGERS MAY BE PICKED UP AND/OR SET DOWN ONLY AT DESIGNATED TAXI RANK OR TAXI STOP, WHICH SHALL EXCLUDE BUS STOPS.

2.ENTRY OR RANKING ON PRIVATE PROPERTY IS NOT PERMITTED WITHOUT WRITTEN PERMISSION OF THE LANDLORD, A COPY OF WHICH MUST BE SUPPLIED TO THE BOARD.

3.WITHOUT HAVING ENTERED INTO AN AGREEMENT WITH OTHER DEPRATORS

3. WITHOUT HAVING ENTERED INTO AN AGREEMENT WITH OTHER OPERATORS ON A COMMON ROUTE, AS CONTEMPLATED BY SECTION 88(2)(B) OF ACT 22 OF 2000, THE PICKING UP OR SETTING DOWN OF PASSENGERS ON SUCH ROUTE IS NOT PERMITTED. A COPY OF SUCH AGREEMENT MUST BE SUPPLIED TO THE BOARD.

4.AT RANKS, WHETHER ON – STREET OR OFF – STREET, ONLY THE TAXIS THAT CAN BE ACCOMODATED IN THE DEMARCATED AREA MAY OCCUPY THE RANK, EXCESS VEHICLES MUST HOLD ELSEWHERE AT DESIGNATED HOLDING AREAS.

5.RANK PERMITS OR LETTERS OF AUTHORITY MUST BE PRODUCED IN PESPECT OF ALL RANKS IN MUNICIPAL AREAS. IN PARTICULAR MAJOR

RESPECT OF ALL RANKS IN MUNICIPAL AREAS, IN PARTICULAR MAJOR TOWNS AND CITIES AND IN PARTICULAR INTER-PROVINCIAL DESTINATIONS.

DESTINATIONS.

6. THE ALLOCATION OF ANY ROUTE OR PORTION OF A ROUTE IS SUBJECT
TO THE CONDITION THAT IT HAS BEEN APPROVED AND ALLOCATED IN
GOOD FAITH AND THAT SUCH ROUTE WILL BE INVALID SHOULD IT
TRANSPIRE THAT THE ROUTE OR PORTION THEREOF WILL, OR HAS
CAUSED CONFLICT DUE TO IT HAVING BEEN APPROVED BASED ON
INCORRECT OR FALSE INFORMATION SUPPLIED TO THE BOARD OR AS A
RESULT OF AN ERROR. IN SUCH INSTANCE THE OPERATING LICENCE
MUST BE RETURNED TO THE BOARD FOR CORRECTION.
7. THE VEHICLE MUST BE COVERED BY MOTOR VEHICLE INSURANCE AS WELL
AS PERSONAL LIABILITY INSURANCE

This gazette is also available free online at www.gpwonline.co.za



LGKZNG43-2023-JAN

**REGION: ALL** 

	1 TOVINGE OF ITWAZAIG-ITALAI		
1)	Application Number: APP0148349	2)	Gazette Number: LGKZNG43-2023-JAN
3)	Applicant: SS MBATHA ID NO. 8504295513082 Association: ESIKHAWINI TAXI ASSOCIATION	4)	Applicant Address: PO BOX 803 ESIKHAWINI 3887
5)	Existing Licence Holder: TE MBATHA ID NO. 3205265154080	6)	Existing Licence Holder Address: P O BOX 803 ESIKHAWINI KWA-ZULU NATAL 3887
7)	Type of application: DECEASED TRANSFER	8)	Operating Licence Number: LGKZN0703001303
9)	Vehicle Type: MINIBUS	10)	1 X 15 (SEATED) + 0 (STANDING)
11)	Region: KING CETSHWAYO		
12.1	2207YW2207W300050655 - ESIKHAWINI (MPEMBENI) TO RICHARDS BAY		
	DEPART ESIKHAWINI TAXI RANK, TURN RIGHT INTO MTHOMBONI ROAD, C MPEMBENI (LEXON TEA ROOM), TURN BACK ALONG D887, STRAIGHT DOW PARKWAY), TURN LEFT INTO WEST CENTRAL ARTERIAL, CARRY STRAIGH RICHARDSBAY, ALONG THE SAME ROUTE.	N THE B	10 (P106), PAST MADLANKALA, TURN RIGHT INTO R34 (JOHN ROSS
12.2	2207YW2207W300050647 - ESIKHAWINI TO RICHARDSBAY		
	DEPART ESIKHAWINI TAXI RANK, TURN LEFT INTO MTHOMBONI ROAD, RIG DOWN THE B10 (P106), PAST MADLANKALA, TURN RIGHT INTO R34 (JOHN I INTO BULLION BOULEVARD, THEN TURN LEFT INTO TAXI CITY RANK RICH/	ROSS PA	RKWAY), TURN LEFT WEST CENTRAL ARTERIAL CARRY STRAIGHT
12.3	2207YW2207XJ00050654 - ESIKHAWINI TO EMPANGENI LOT 63		
	DEPART ESIKHAWINI RANK, TURN LEFT INTO MTHOMBONI ROAD, STRAIGI PARKWAY), STRAIGHT INTO MAIN ROAD, OFF LOADING AT SPEEDY, TURN TOTAL GARAGE, TURN RIGHT INTO MAXWELL STREET, THEN LEFT INTO L	LEFT IN	TO PRESIDENT SWART AVENUE, OFF LOADING AT CENTRAL PARK,
12.4	2207YW2207W300050648 - ESIKHAWINI TO RICHARDS BAY VIA ALTON		
	2. DEPART ESIKHAWINI RANK, LEFT INTO MTHOMBONI ROAD, RIGHT INTO MDLEBE MPUMA (EAST), INTO MELONI (P106), CARRY ON STRAIGHT DOWN THE B10 (P106), PAST MADLANKALA, TURN RIGHT INTO R34 (JOHN ROSS PARKWAY), TURN RIGHT INTO ALUMINA ALLEE, 100 METRES AWAY FROM THE ROAD, OFF LOADING AT BUS STOP (MARINGINI), RETURN. STRAIGHT ACROSS ALUMINA ALLEE, OFF LOADING AT AMALGAMATED, ENGINE GARAGE, IKHWEZI DEPORT BELL, SHELL GARAGE, ZCBF, DOLLAR DRIVE, TURN RIGHT AND LEFT INTO BULLION BOULEVARD AND TURN LEFT INTO TAXI RANK RICHARDSBAY, AND RETURN ALONG THE SAME ROUTE.		
12.5	2207YW2207XJ00050650 - ESIKHAWINI TO EMPANGENI RAIL		
	DEPART ESIKHAWINI RANK, TURN LEFT INTO MTHOMBONI ROAD, CARRY 1834 (JOHN ROSS PARKWAY), STRAIGHT INTO TANNER ROAD, OFF LOADIN RANK, OFF LOADING THEN TURN INTO MAIN ROAD, TURN LEFT AND RIGHT STREET, THEN LEFT INTO LOT 63 TAXI RANK, TURN RIGHT INTO N2 (NGOYS TO EMPANGNI CIRCLE, LEFT INTO TANNER ROAD, THEN RIGHT INTO B-RAMAXWELL STREET, LEFT INTO LOT 63, TAXI RANK EMPANGENI AND RETUR	G AT KE T GRANT A X ROA NK, TURI	NTUCKY, POST OFFICE, EMRICMOTORS AND TÜRN LEFT INTO B HAM HIGHWAY, BACK INTO R34, TURN RIGHT INTO MAXWELL DS) STRAIGHT N RIGHT INTO TANNER ROAD, TURN LEFT INTO R34, RIGHT INTO
12.6	2207YW2207XJ00050657 - ESIKHAWINI (PORT DUNFORD) TO EMPANGENI		
	DEPART ESIKHAWINI RANK TO PORT DUNFORD, ALONG D537 TO KWAMOL STRAIGHT TO MASONGO X ROADS, TURN LEFT INTO MOLEBE MPUMA, RIG MADLANKAL, TURN LEFT INTO R34 (JOHN ROSS PARKWAY), TURN LEFT IN MOTORS, LEFT INTO B-RANK, BACK INTO MAIN ROAD, LEFT AND RIGHT IN INTO LOT 63 TAXI RANK EMPANGNI, AND RETURN ALONG THE SAME ROU	HT INTO TO TANN TO GRAN	MELONI (P106), CARRY STRAIGHT DOWNTHE B10 (P106), PAST IER ROAD, OFFLOADING AT KENTUCKY, POST OFFICE, EMRIC
12.7	2207YW21004R10050659 - ESIKHAWINI TO DURBAN		

DEPART ESIKHAWINI RANK, CARRY STRAIGHT INTO D1567, TURN LEFT INTO N2 FREEWAY, CARRY ON STRAIGHT AND TURN RIGHT INTO ARGYLE ROAD, TURN LEFT INTO UMGENI ROAD, TURN RIGHT INTO LEOPOLD STREET, OFF LOADING AT DURBAN STATION, CARRY STRAIGHT TO MARKET STREET, OFF LOADING AT BEREA NEW MARKET DURBAN, RETURN ALONG THE SAME ROUTE.



LGKZNG43-2023-JAN

**REGION: ALL** 

12.8

2207YW2207YW00050661 - 1.PASSENGERS MAY BE PICKED UP AND/OR SET DOWN ONLY AT DESIGNATED TAXI RANK OR TAXI STOP, WHICH SHALL EXCLUDE BUS STOPS.

2.ENTRY OR RANKING ON PRIVATE PROPERTY IS NOT PERMITTED WITHOUT WRITTEN PERMISSION OF THE LANDLORD, A COPY OF WHICH MUST BE SUPPLIED TO THE BOARD.

3.WITHOUT HAVING ENTERED INTO AN AGREEMENT WITH OTHER DEPRATORS

3. WITHOUT HAVING ENTERED INTO AN AGREEMENT WITH OTHER OPERATORS ON A COMMON ROUTE, AS CONTEMPLATED BY SECTION 88(2)(B) OF ACT 22 OF 2000, THE PICKING UP OR SETTING DOWN OF PASSENGERS ON SUCH ROUTE IS NOT PERMITTED. A COPY OF SUCH AGREEMENT MUST BE SUPPLIED TO THE BOARD.

4.AT RANKS, WHETHER ON – STREET OR OFF – STREET, ONLY THE TAXIS THAT CAN BE ACCOMODATED IN THE DEMARCATED AREA MAY OCCUPY THE RANK, EXCESS VEHICLES MUST HOLD ELSEWHERE AT DESIGNATED HOLDING AREAS.

5.RANK PERMITS OR LETTERS OF AUTHORITY MUST BE PRODUCED IN PESPECT OF ALL RANKS IN MUNICIPAL AREAS. IN PARTICULAR MAJOR

RESPECT OF ALL RANKS IN MUNICIPAL AREAS, IN PARTICULAR MAJOR TOWNS AND CITIES AND IN PARTICULAR INTER-PROVINCIAL DESTINATIONS.

DESTINATIONS.

6. THE ALLOCATION OF ANY ROUTE OR PORTION OF A ROUTE IS SUBJECT
TO THE CONDITION THAT IT HAS BEEN APPROVED AND ALLOCATED IN
GOOD FAITH AND THAT SUCH ROUTE WILL BE INVALID SHOULD IT
TRANSPIRE THAT THE ROUTE OR PORTION THEREOF WILL, OR HAS
CAUSED CONFLICT DUE TO IT HAVING BEEN APPROVED BASED ON
INCORRECT OR FALSE INFORMATION SUPPLIED TO THE BOARD OR AS A
RESULT OF AN ERROR. IN SUCH INSTANCE THE OPERATING LICENCE
MUST BE RETURNED TO THE BOARD FOR CORRECTION.
7. THE VEHICLE MUST BE COVERED BY MOTOR VEHICLE INSURANCE AS WELL
AS PERSONAL LIABILITY INSURANCE



LGKZNG43-2023-JAN

**REGION: ALL** 

Application Number: APP0148454 Gazette Number: LGKZNG43-2023-JAN 1) 2) 3) Applicant: TM MAKHANYA 4) Applicant Address: ID NO. 7403205881088 Association: MANDINI-SUNDUMBILI AND TUGELA TAXI O.A SUNDUMBILI Existing Licence Holder Address: P. O. BOX 4101 Existing Licence Holder: NE MAKANYA 5) 6) ID NO. 5106060692084 SUNDUMBILI Type of application: DECEASED TRANSFER AND NEW OPERATING LICENCE 7) 8) Operating Licence Number: LGKZN0903000056 Vehicle Type: MINIBUS 1 X 15 (SEATED) + 0 (STANDING) 10) 9)

Region: ILEMBE 11)

12.1 2206WA2206W900047517 - MANDINI TAXI BANK TO NONGOMA

> FROM MANDINI TAXI RANK USE THE OUTWARDS ROUTES AS STATED IN ROUTE 2 ABOVE THEN ALONG R66 BECOMING KING DINIZULU HIGHWAY IN ULUNDI WHICH CHANGES BACK TO R66 AFTER PASSING ULUNDI. THEN IN NONGOMA STILL ALONG THE SAME ROUTE TURN LEFT INTO NONGOMA TAXI RANK.

FROM NONGOMA TAXI RANK TURN RIGHT INTO R66 THEN PROCEED STRAIGHT TO THE STARTING POINT USING THE SAME FORWARD ROUTE.

12.2 2206WA2202H110047518 - MANDINI TO EMPANGENI

> FROM MANDINI TAXI RANK EITHER DRIVE ALONG ROAD NO.P459 THEN JOIN ROAD NO.258 TOWARDS R102 NORTHWARDS OR DRIVE ALONG ROAD NO.P459 BECOMING WHITE STREET AT ISITHEBE AND PROCEED ALONG AS DETAILED ABOVE IN ROUTE 2 TOWARDS R102,AT EMPANGENI R102 BECOMES GRANTHAM HIGHWAY THEN TURN RIGHT TOWARDS FOURTH AVENUE CIRCLE THEN LEFT AND DRIVE ALONG TANNER ROAD THEN RIGHT INTO A DRIVE-WAY WHICH LEADS TO EMPANGENI TAXI RANK A AND FINALLY LEFT INTO A LONG DISTANCE TAXI RANK.

REVERSE ROUTE.

FROM EMPANGENI TAXI RANK JOIN TANNER ROAD THEN TURN LEFT AND DRIVE INTO FOURTH AVENUE CIRCLE AND PROCEED ALONG R102. USE THE SAME FORWARD ROUTE TO DRIVE BACK TO THE STARTING POINT.

12.3 2206WA1205GJ10047523 - MANDINI TO STANGER

> FROM MANDINI TAXI RANK MAKE USE OF OUTWARD ROUTES AS DETAILED IN ROUTE 1 ABOVE THEN AT AN INTERSECTION OF R102 AND BLYTHEDALE BEACH IN STANGER TURN RIGHT INTO LINK STREET AND RIGHT AGAIN JOINING BALCOMB STREET THEN LEFT INTO STANGER TAXI RANK. RETURN USING THE SAME ROUTE

12.4 2206WA2206LS10047529 - MANDINI TAXI RANK TO DURBAN TAXI RANK

2206WA2206LS10047529 - MANDINI I AXI RANK IO DURBAN I AXI RANK
FROM MANDINI TAXI RANK PROCEED ALONG AN OUTWARD ROAD FROM THE RANK THEN TURN RIGHT INTO ROAD NO.P459, DRIVE ALONG THEN
TURN LEFT INTO ROAD NO.258 THEN PROCEED ONTO AN ON RAMP TO R102, TURN LEFT SOUTHWARDS ALONG R102.AT STANGER TURN LEFT INTO
BLYTHEDALE BEACH DRIVE ALONG R74 AND THEN JOIN INTO N2 FREEWAY. PROCEED ALONG N2 FREEWAY AND TURN LEFT AT UMHLANGA INTO M41
LEFT INTO M4, THEN PROCEED TOWARDS THE CITY CENTRE ALONG M4 AND TURN RIGHT INTO M17W ARGYLE ROAD THEN LEFT INTO R102 UMGENI
ROAD. PROCEED ALONG AND TURN RIGHT INTO LEOPOLD STREET THEN LEFT MARKET ROAD AND THEN JOIN WILLIAMS ROAD. TURN RIGHT INTO
SMITH STREET THEN RIGHT INTO WARWICK AVENUE. RIGHT INTO ALICE STREET AND THEN LEFT INTO ALBERT STREET AND PARK ON THE RIGHT
INTO THE TEACHER'S CENTRE TAXI RANK.

ALTERNATIVE ROUTE

FROM MANDINI TAXI RANK PROCEED AS STATED ABOVE IN ROUTE 1.ALONG ROAD NO.258 TURN RIGHT INTO N2 FREEWAY DRIVE ALONG AND AT E.B. CLOETE JUNCTION TURN LEFT INTO N3 TOWARDS EAST THEN JOIN OLD DUTCH ROAD BECOMING ALICE STREET THEN RIGHT INTO MARKET ROAD PROCEED ALONG AND DROP OFF PASSENGERS AT BEREA STATION THEN PROCEED ALONG WILLIAMS ROAD AND TURN RIGHT INTO SMIT STREET AND PROCEED AS STATED ABOVE TO THE FINAL DESTINATION.

RETURN ROUTE

FROM TEACHER'S CENTRE TAXI RANK EITHER RIGHT INTO UMGENI ROAD TURN RIGHT INTO LEOPOLD STREET AND JOIN CANONGATE ROAD THEN PROCEED STRAIGHT INTO N3 FREEWAY AND DRIVE BACKWARDS USING THE SAME FORWARD ROUTE AS STATED ABOVE OR DRIVE ALONG UMGENI ROAD THEN PROCEED AS STATED IN THE FORWARD ROUTE ABOVE.

12.5

2206WA2100DX10047487 - MANDINI TAXI RANK TO MELMOTH TAXI RANK FROM MANDINI TAXI RANK USE THE OUTWARD ROUTES AS STATED IN ROUTE 2 ABOVE THEN ALONG R66/ R34 MELMOTH BECOMING PIET RETIEF STREET TURN RIGHT INTO VICTORIA STREET AND THEN TURN LEFT INTO MELMOTH TAXI RANK.

FROM MELMOTH TAXI RANK TURN RIGHT INTO VICTORIA STREET AND LEFT INTO PIET RETIEF STREET BECOMING R66 PROCEED ALONG BACKWARDS TO THE STARTING POINT USING THE SAME FORWARD ROUTE



### GAZETTE LGKZNG43-2023-JAN

**REGION: ALL** 

#### 12.6 2206WA22071T10047514 - MANDINI TO ESHOWE

FROM MANDINI TAXI RANK TURN LEFT INTO ROAD NO.P459 BECOMING WHITE STREET AT ISITHEBE WHICH ALSO CHANGES INTO ROAD NO. P265, PROCEED ALONG AND TURN LEFT AND JOIN R102. TURN LEFT AND PROCEED ALONG R66, TURN LEFT INTO ROAD NO. P323 BECOMING JOHN ROSS HIGHWAY THEN RIGHT INTO OSBORNE ROAD AND INTO A ROAD WHICH LEADS TO ESHOWE TAXI RANK.

#### ALTERNATIVE ROUTE:

FROM MANDINI TAXI RANK TURN RIGHT INTO ROAD NO.459 TURN LEFT INTO ROAD NO. 258 PROCEED STRAIGHT AND TURN LEFT INTO R102 THEN DRIVE ALONG AS STATED ABOVE TO THE FINAL DESTINATION.

ALTERNATIVELY:
DRIVE ALONG ROAD NO.258 AND TURN LEFT INTO N2 FREE WAY THEN LEFT INTO R66 ESHOWE DIRECTION
AND PROCEED ALONG R66 THEN LEFT TURN INTO KANGELA ROAD AND LEFT TURN IN TO MANGOSUTHU
BUTHELEZI DRIVE AND LEFT INTO OSBORNE ROAD THEN RIGHT INTO A ROAD WHICH LEADS TO ESHOWE TAXI RANK.

#### REVERSE ROUTE:

FROM ESHOWE TAXI RANK TURN LEFT INTO MAIN ROAD THEN RIGHT INTO JOHN ROSS HIGHWAY BECOMING ROAD NO.P323 AND THEN DRIVE BACKWARDS USING THE SAME FORWARD ROUTE OR FROM JOHN ROSS HIGHWAY PROCEED INTO OSBORNE ROAD, THEN RIGHT INTO MANGOSUTHU BUTHELEZI DRIVE AND RIGHT INTO KANGELA ROAD THEN RIGHT INTO R66 AND DRIVE BACKWARDS USING THE SAME FORWARD

#### 12.7

2206WA2206W900047516 - MANDINI TAXI RANK TO MTUBATUBA TAXI RANK FROM MANDINI TAXI RANK USE THE OUTWARD ROUTES MENTIONED IN ROUTE 2 ABOVE THEN ALONG ROAD NO. 258 TURN LEFT AND PROCEED ALONG N2 FREE WAY. DRIVE ALONG N2 AND AFTER PASSING KWAMSANE TOWNSHIP TURN RIGHT INTO ROAD NO.P237/ R618 PROCEED ALONG THEN TURN LEFT INTO RIVERVIEW ROAD AND THEN RIGHT INTO INYATHI ROAD RIGHT AGAIN INTO INKOSI MTUBATUBA ROAD THEN PROCEED STRAIGHT TO THE TAXI RANK.

FROM MTUBATUBA TAXI RANK DRIVE ALONG INKOSI MTUBATUBA ROAD THE TURN LEFT INTO INYATHI ROAD AND THEN DRIVE BACKWARDS USING THE SAME FORWARD ROUTE

#### 2206WA2207XJ10047520 - MANDINI TAXI RANK TO EMPANGENI TAXI RANK 12.8

FROM MANDINI TAXI RANK TO EMPANGENI TAXI RANK, TURN RIGHT FROM MANDINI ROBOT, TURN LEFT INTO R102 (N2), TURN RIGHT USING TANNER ROAD TO EMPANGENI TAXI RANK DROP OFF AND PICK UP AT THE RANK, BACK TO MANDINI USING THE SAME ROUTE

#### 12.9

2206WA22074410047527 - MANDINI TAXI RANK TO MKUZE TAXI RANK FROM MANDINI TAXI RANK MAKE USE OF OUTWARDS ROUTES AS DETAILED IN ROUTES 8 & 9 ABOVE, THEN ALONG R102 PROCEED ALONG AS STATED IN ROUTE 14 ABOVE AND ARRIVE AT MKUZE TAXI RANK.

3)



## **GAZETTE**

LGKZNG43-2023-JAN

**REGION: ALL** 

Application Number: APP0148622 1)

Applicant: EB HLONGWA ID NO. 6403180444085

Association: NONGOMA TAXI ASSOCIATION

Existing Licence Holder: NN HLONGWA 5)

ID NO. 6106095708086

Type of application: RENEWAL AND DECEASED TRANSFER 7)

Vehicle Type: MINIBUS 9) Region: ZULULAND

11)

Gazette Number: LGKZNG43-2023-JAN 2)

4) Applicant Address: NONGOMA 3950

Existing Licence Holder Address: PO BOX 1851 6)

NONGOMA

8) Operating Licence Number: LGKZN0803001139

1 X 15 (SEATED) + 0 (STANDING) 10)

12.1 22076I21004R10050355 - NONGOMA TO DURBAN

> FROM AN APPROVED NONGOMA TAXI RANK, TURN RIGHT TO NONGOMA MAIN ROAD INTO R66, PROCEED ALONG R66 AND PASS ULUNDI AND MELMOTH (NO DROP OR PICK UP WILL BE MADE). PROCEED INTO R34 AND PASS NDUNDULU AND TURN RIGHT INTO R66 AND PASS ESHOWE. FROM ESHOWE TOWN TURN LEFT TO TOTAL GARAGE (WHICH IS REFRESHMENT AREA. NO DROP OR PICK UP WILL BE MADE). PROCEED ALONG R66 AND PASS GINGINDLOVU (NO DROP OR PICK UP WILL BE MADE), AND PROCEED TO DOKODWENI N2 ON-RAMP TURN RIGHT AND JOIN N2 TOLL ROAD, PASS THROUGH UNVOTI PLAZA AND PASS BALLITO AND TURN INTO RIGHT INTO M4 (DROP MAY BE MADE), NO PICKUPS), AND PROCEED ALONG M4 TO DURBAN INTO ORDINANCE ROAD, TURN LEFT INTO SOLDIERS WAY (DROP OFF AT THE KINGS GATE), TURN RIGHT INTO LEOPOLD ROAD REACHING WARWICK AVENUE, TURN RIGHT AND (DROP CAN BE MADE AT MARKET, NO PICK-UPS, PROCEED TO ALBERT ROAD AND TURN RIGHT TO DURMAND POLITE UMNGENI ROAD, AND EXIT LEFT TO OSBORNE STREET AT THE APPROVED TAXI RANK. OFF LOAD, LOAD AND RETURN ALONG THE FORWARD ROUTE

ALTERANTIVE ROUTE

FROM APPROVED TAXI RANK IN NONGOMA FOLLOW ROUTE AS PER NO.1 ABOVE UP TO BALLITO, PROCEED ALONG N2 TOLL ROAD THROUGH UMVOTI PLAZA AND EXIT TO R102 AT THE GATEWAY MALL TO UMNGENI ROAD, TURN LEFT AND DROP OFF AT THE DURBAN STATION, PROCEED TO LEOPOLD ROAD AND DROP OFF AT KING'S GATE AND PROCEED ALONG AS DETAILED ABOVE.

FROM APPROVED TAXI RANK IN NONGOMA, PROCEED TO N2 TOLL ROAD, EXITING LEFT INTO N3. PROCEED ALONG N3, EXIT TO M13. DROP-OFF AT ENGEN GARAGE, CROSS OVER TO WARWICK AVENUE, INTO ALICE ROAD (DROP WILL BE MADE AT GREY STREET), PROCEED TO AN APPROVED RANK AT OSBORNE STREET AND RETURN ALONG ROUTE NUMBER 1 ABOVE.

12.2 22076I2202BQ10050359 - NONGOMA TO NEWCASTLE

FROM NONGOMA TAXI RANK, TURN LEFT INTO R618, PROCEED ALONG R618 TO NGOME (DROP ONLY), AND TURN LEFT INTO R69, AND CROSS OVER TO R33 ALONG VRYHEID. PROCEED ALONG R33 AND BLOOD RIVIER T-JUNCTION TURN RIGHT INTO R34 PROCEED ALONG R34 TO UTRECHT (DROP CAN BE MADE ONLY). PROCEED ALONG R34 AND PASS OSIZWENI AND MADADENI (NO DROP ONLY) AND PROCEED TO NEWCASTLE, INTO NEWCASTLE TAXI RANK. OFF LOAD, LOAD AND RETURN ALONG THE FORWARD ROUTE IN REVERSE.

12.3 22076I2207J510050360 - NONGOMA TO VRYHEID

FROM NONGOMA TAXI RANK, TURN LEFT INTO R618, PROCEED ALONG R618 TO NGOME (DROP CAN BE MADE ONLY), PROCEED ALONG R618 AND TURN LEFT INTO R69, PROCEED ALONG TO VRYHEID TAXI RANK. OFFLOAD, LOAD AND RETURN ALONG FORWARD ROUTE IN REVERSE.

22076I22076I00050361 - NONGOMA TO PONGOLA 12.4

> FROM NONGOMA TAXI RANK, TURN RIGHT INTO R66, PROCEED ALONG R66 AND PASS MAHLANGASI (DROP CAN BE MADE), AND PROCEED TO MAGUDU ALONG R66, AT THE T JUNCTION TURN LEFT ALONG N2 ROAD, ENTERING TOWN, AND TURN RIGHT TO THE APPROVED TAXI RANK IN PONGOLA. OFF-LOAD, LOAD AND RETURN ALONG FORWARD ROUTE IN REVERSE

22076I22077Z10050362 - NONGOMA TO MKHUZE 12.5

> FROM NONGOMA TAXI RANK, TURN LEFT TO MAIN ROAD AND PROCEED TO THE JUNCTION AND TAKE RIGHT ALONG R618 AT SIPHAMBANWENI, TURN LEFT ALONG P234, AND PASS EKUTHOKOZENI (PICK-UPS IS MADE SUBJECT TO CONDITION 5 BELOW), PROCEED ALONG P234 TO N2 AND CROSS OVER TO N2 TO MKHUZE MAIN ROAD AND TURN LEFT TO APPROVED TAXI RANK AT MKHUZE. OFFLOAD AND LOAD RETURN ALONG THE FORWARD ROUTE IN REVERSE.

22076I2207XJ10050363 - NONGOMA TO EMPANGENI 12.6

FROM NONGOMA TAXI RANK TURN LEFT TO THE MAIN ROAD AT THE JUNCTION TURN RIGHT ALONG R618, AND PASS ALONG BUXEDEN AND HLABISA (NO PICK AND DROP MADE), PROCEED TO MATUBATUBA, AT THE N2 JUNCTION, TURN RIGHT INTO N2 AND PROCEED TO RICHARDS BAY (DROP IS MADE, NO PICK UPS). PROCEED ALONG R94 TO EMPANGENI AND DROP OFF ONLY PASSENGERS AT 'B' RANK AND PROCEED TO 'A' RANK. OFF-LOAD, LOAD AND RETURN ALONG THE FORWARD ROUTE IN REVERSE.

ALTERNATIVE HOUTE
FROM NONGOMA TAXI RANK, TURN RIGHT ALONG R66 AND PASS ULUNDI (NO PICK OR DROP) AND PROCEED TO MELMOTH ALONG R66 AND DROP
WILL BE MADE ONLY. PROCEED ALONG R34 TO NDUNDULU (DROP ONLY), AND PROCEED ALONG R34 TO EMPANGENI. OFFLOAD AND LOAD AT
EMPANGENI 'A' RANK AND RETURN ALONG THE FORWARD ROUTE IN REVERSE.

12.7 22076I11008Z10050364 - NONGOMA TO JOHANNESBURG

FROM NONGOMA APPROVED TAXI RANK, TURN LEFT AT JUNCTION, TURN RIGHT INTO R618, PROCEED ALONG R618 INTO R69. PROCEED ALONG R69 AND PASS VRYHEID AND CROSS OVER INTO R33; AT BLOOD RIVIER T JUNCTION TURN RIGHT INTO R34, AND PASS UTRECHT AND NEWCASTLE (NO PICK UP OR DROP WILL BE MADE). AT NEWCASTLE TURN RIGHT INTO N11. PROCEED ALONG N11 TO VOLKRUST (REFRESHMENT POINT) (NO PICK UP PICK), TURN LEFT INTO R23 AND PROCEED TO STANDERTON, HEIDELBERG AND BALFOUR (DROP CAN BE MADE, NO PICKS UPS), AND PROCEED INTO N3 SUBWAY AND TURN RIGHT INTO N3. PROCEED ALONG N3 TO JOHANNESBURG, AND PASS BOKSBURG, VOSLOORUS (NO PICK OR DROP) AND TURN LEFT INTO M2. PROCEED ALONG M2 AND TURN LEFT INTO M2. PROCEED ALONG M2 AND TURN LEFT INTO M2. PROCEED ALONG M3 AND TURN LEFT INTO RISSIK STREET, INTO WOLMARANS STREET, TURN RIGHT INTO WANDERERS STREET AND TURN LEFT INTO AN APPROVED TAXI RANK. OFFLOAD AND LOAD AND RETURN ALONG THE FORWARD ROUTE IN REVERSE.

12.8 22076|22076|00050365 - NONGOMA TO UMFOLOZI

FROM APPROVED TAXI RANK IN NONGOMA, TURN RIGHT INTO R66, PROCEED ALONG R66 AND PASS HOLINYOKA (DROPPING ONLY), TURN LEFT TO L428 TO EZIMPISINI AREA (DROPPING ONLY) AND RETURN TO R66, PROCEEDING ALONG R66 TO DENGE AREA (DROP ONLY), TURN RIGHT INTO D1819 TO KWA-MINYA AREA, INTO R618, TURN RIGHT TO NONGOMA TOWN 2 INTO R66 AND PROCEED TO KWA-GOMONDO AREA, TURN LEFT ALONG D1818 AND PROCEED TO KWAMPUNZA AREA AND RETURN TO R66. PROCEED ALONG R66 TO ESIGANGENI AREA AND TURN RIGHT INTO D1821 TO PHANGODE AND RETURN TO R66. PROCEED ALONG R66 TO MFEMFENI AREA, TURN LEFT INTO P703 TO MATHENI AREA AND UKHUKHO AND RETURN TO R66. PROCEED ALONG R66 TO KWA-MUSI AREA AND TO MFOLOZI APPROVED TAXI RANK AND RETURN ALONG THE FORWARD ROUTE IN



LGKZNG43-2023-JAN

**REGION: ALL** 

| 12.9 | 22076|22076|00050366 - NONGOMA TO MAPHOPHOMA

FROM APPROVE TAXI RANK IN NONGOMA, TURN LEFT INTO MAIN ROAD, INTO ESIKHALENI AREAS TURN LEFT INTO D1810 TO MAPHOPHOMA. TURN LEFT INTO D1855 TO EKUVUKENI AREA AND RETURN BACK INTO D1810. PROCEED ALONG D1810 AND TURN RIGHT INTO D1853 TO SHELEZA AND PASS MPUMALANGA AREA AND RETURN BACK INTO D1810. PROCEED ALONG D1810 AND TURN LEFT INTO D1903 TO DABHAZI AREA AND RETURN BACK INTO D1810. PROCEED ALONG D1810 AND PASS HLAMBANYATHI AREA , INTO R618 AND PASS HLABISA AND PROCEED TO MAPHOPHOMA APPROVED TAXI RANK. OFFLOAD, LOAD AND RETURN ALONG THE FORWARD ROUTE IN REVERSE.

12.10 22076|22076|00050367 - NONGOMA TO BUXEDEN

FROM APPROVED TAXI RANK IN NONGOMA, INTO R618, AT ESIPHAMBANWENI TURN RIGHT INTO D1801 TO ESIKHOKHWANENI, TURN RIGHT INTO R618. AT ODUSHWINI AREA TURN RIGHT INTO D1856 TO ESIDINSINI AND PASS NJAMPELA AREA INTO D1810, TURN RIGHT INTO R66 INTO NONGOMA MAIN ROAD.

ALTERNATIVE ROUTE

FROM APPROVED TAXI RANK IN NONGOMA UP TO R618 PROCEED TO DUSHWINI, TURN LEFT INTO D1857 TO DONGOTHULI AREA, AND RETURN BACK TO R618 AND PROCEED TO ESINKONKONKO AREA, TURN LEFT INTO D2032 TO MTHWADLANA AREA AND RETURN BACK INTO R618 TO BUXEDEN TAXI RANK. OFFLOAD, LOAD AND RETURN ALONG THE FORWARD ROUTE IN REVERSE.

12.11 22076l22076l00050368 - NONGOMA TO USUTHU

FROM APPROVED TAXI RANK IN NONGOMA TURN LEFT INTO R66, AT ESIGANGENI AREA TURN RIGHT TO D1821 TO PHANGODE, TURN RIGHT INTO D1820 TO USUTHU APPROVED TAXI RANK. OFFLOAD, LOAD AND RETURN ALONG THE FORWARD ROUTE IN REVERSE.

12.12 | 22076|22076|00050373 - CONDITIONS/RESTRICTIONS

1. PASSENGERS MAY BE PICKED UP AND/OR SET DOWN ONLY AT DESIGNATED TAXI RANK OR TAXI STOP, WHICH SHALL EXCLUDE BUS STOPS.

2. ON THE INBOUND TRIP TO DURBAN, VOSLOORUS, NEWCASTLE, LADYSMITH, EMPANGENI, MANDINI AND ULUNDI, NO PASSENGERS MAY BE PICKED UP END ROUTE FROM LEAVING THE MAGISTERIAL OF NONGOMA UNTIL REACHING THE DESTINATION RANK.

3. ON THE RETURN TRIP TO NONGOMA, NO PASSENGERS MAY BE SET DOWN UNTIL REACHING THE MAGISTERIAL DISTRICT OF NONGOMA.

4. ENTRY OR RANKING ON PRIVATE PROPERTY IS NOT PERMITTED WITHOUT PERMISSION OF THE LANDLORD, A COPY OF WHICH MUST BE SUPPLIED TO THE BOARD BEFORE ISSUE OPERATING LICENCE.

5. WITHOUT HAVING ENTERED INTO AN AGREEMENT WITH OTHER OPERATORS ON A COMMON ROUTE, AS CONTEMPLATED BY SECTION 88 (2) (B) OF ACT 22 OF 2000, THE PICKING UP OR SETTING DOWN OF PASSENGERS ON SUCH ROUTE IS NOT PERMITTED. A COPY OF SUCH AGREEMENT MUST BE SUPPLIED TO THE BOARD.

6. AT RANKS, WHETHER ON -STREET OR OFF-STREET, ONLY THE TAXIS THAT CAN BE ACCOMMODATED IN THE DEMARCATED AREA MAY OCCUPY THE RANK, EXCESS VEHICLES MUST HOLD ELSEWHERE AT DESIGNATED HOLDING AREAS.

7. RANK PERMITS OR LETTERS OF AUTHORITY MUST BE PRODUCED IN RESPECT OF ALL RANKS IN MUNICIPAL ARREARS, IN PARTICULAR MAJOR TOWNS AND CITIES

8. THE ALLOCATION OF ANY ROUTE OR PORTION OF A ROUTE IS SUBJECT TO THE CONDITION THAT IT HAS BEEN APPROVED AND ALLOCATED IN GOOD FAITH AND THAT SUCH ROUTE WILL BE INVALID SHOULD IT TRANSPIRE THAT THE ROUTE OR PORTION THEREOF WILL, OR HAS CAUSED CONFLICT DUE TO IT HAVING BEEN APPROVED BASED ON INCORRECT OR FALSE INFORMATION SUPPLIED TO THE BOARD OR AS A RESULT OF AN ERROR. IN SUCH INSTANCE THE OPERATING LICENCE MUST BE RETURNED TO THE BOARD FOR CORRECTION.

9. THE VEHICLE MUST BE COVERED BY MOTOR VEHICLE INSURANCE AS WELL AS PERSONAL LIABILITY INSURANCE.



LGKZNG43-2023-JAN

1)	Application Number: APP0148637	2)	Gazette Number: LGKZNG43-2023-JAN	
3)	Applicant: LN SHOBA ID NO. 6606235358080 Association: IXOPO & DISTRICT TAXI ASSOCIATION	4)	Applicant Address: P O BOX 805 IXOPO KWA ZULU NATAL 3276	
5)	Existing Licence Holder: NOT APPLICABLE ID NO. NOT APPLICABLE	6)	Existing Licence Holder Address: NOT APPLICABLE	
7)	Type of application: NEW OPERATING LICENCE	8)	Operating Licence Number: LGKZN0503000316	
9)	Vehicle Type: MINIBUS	10)	1 X 15 (SEATED) + 0 (STANDING)	
11)	Region: HARRY GWALA			
12.1	22069U22069U00051100 - IXOPO TO NOKWEJA			
	FROM IXOPO TAXI RANK TURN LEFT INTO P312 ROAD TURN INTO P408 ROAD ABOUT 3KM TO THE P5 ROAD TURN RIGHT AND PROCEED ABOUT 10KM AND TURN LEFT INTO P112 ROAD, PROCEED ABOUT 10KM AND TURN LEFT INTO D310 AND D309 ROAD TO NOKWEJA. PICKING AND DROPPING PASSENGERS ALONG THE ROUTE. RETURN TO IXOPO USING THE SAME ROUTE.			
12.2	22069U2206A010051101 - IXOPO TO RICHMOND FROM IXOPO TAXI RANK TURN RIGHT INTO P312 AFTER 1KM TURN LEFT IN PROCEED TO SHEPTONE STREET AND NELSON STREET TAXI RANKS. NO F IXOPO USING THE SAME ROUTE.			
12.3	22069U22069U00051091 - IXOPO TO BLAZIUS STORE			
	FROM IXOPO TAXI RANK, TURN RIGHT INTO P 312, TURN LEFT TO P23–1 PADROPPING OF PASSENGERS AND RETURN TO IXOPO TAXI RANK USING TH			
12.4	22069U3202D410051093 - IXOPO TO UMZIMKULU			
	FROM IXOPO TAXI RANK TURN THE LEFT INTO P312 ROAD AFTER 2KM TUF TUN LEFT INTO UMZIMKULU TAXI RANK. PICKING AND DROPPING OF PASS ROUTE			



LGKZNG43-2023-JAN

1)	Application Number: APP0148662	2)	Gazette Number: LGKZNG43-2023-JAN
3)	Applicant: TG KESWA ID NO. 7701126000088 Association: UMZIMKHULU TAXI OWNERS ASSOCIATION	4)	Applicant Address: P O BOX 91 UMZIMKHULU
5)	Existing Licence Holder: NOT APPLICABLE ID NO. NOT APPLICABLE	6)	3297 Existing Licence Holder Address: NOT APPLICABLE
7)	Type of application: NEW OPERATING LICENCE	8)	Operating Licence Number: NOTAVAILABLE
9)	Vehicle Type: MINIBUS	10)	1 X 15 (SEATED) + 0 (STANDING)
11)	Region: HARRY GWALA		
12.1	3100LL21007710047955 - FROM UMZIMKULU TO DESTINATION :HARDING FR CLYDESDALE PROCEED AND PASS IBISI TOWNSHIP PROCEED AND PASS RIGHT TO RIETVLEI TAXI RANK AND HOSPITAL THERE ARE DROP-OFF AND TURN LEFT AT MAGALELA JOIN N2 DROP -OFF AND PICK-UPS PROCEED AN STREET PROCEED AND TURN LEFT JOIN FIELD STREET TO HARDING TAXI	RIETVLE PICK-UF ID TURN	I SECONDARY SENIOR SECONDARY SCHOOL PROCEED AND TURN 'PS RETURN BACK AND TURN RIGHT JOIN R56 PROCEED ABND RIGHT JOIN MARCHISON STREET AND CROSS MASGRAVE
12.2	3100LL21009Z10047056 - FROM UMZIMKULU TAXI RANK TURN RIGHT JOIN P PROCEED AND PASS RIETVLEI LOCATION PROCEED AND PASS NGQUMAF PROCEED AND JOIN HOPE STREET TURN RIGHT JOIN DOWER STREET TO	HENI JU	CTION PROCEED AND TURN RIGHT JOIN R56, PASS WIMPY
12.3	3100LL2100D510047050 - UMZIMKULU TO MATATIELE FROM UMZIMKULU TAXI RANK TURN RIGHT JOIN R56 PASS CLYDESDALE P TURN RIGHT JOIN R56 PASS WIMPY, PROCEED JOIN HOPE STREET PROCE JOIN MARKET STREET TO MATATIELE TAXI RANK AND RETURN ON THE SA	ED AND	TURN LEFT JOIN R56 PASS CEDAVILLE PROCEED AND TURN RIGHT
12.4	3100LL22068T10047952 - UMZIMKULU - PIETERMARITZBURG		
	FROM UMZIMKHULU TAXI RANK TURN LEFT JOIN R56 PASS IXOPO PROCEE JOIN ALEXANDER PROCEED TURN LEFT JOIN CHIEF ALBERT STREET PRO JOIN BOSCHOF TURN LEFT TO SHOPRITE PIETERMARITZBURG TAXI RANK	CEED TU	RN RIGHT JOIN LANGALIBALELE STREET PROCEED TURN LEFT
12.5	3100LL2206LS10047062 - UMZIMKHULU TO DURBAN UMZIMKHULU TAXI RANK TURN LEFT JOIN R56 PROCEED PASS IXOPO PAS N3 PASS CAMPERDOWN PASS MARIAN HILL TOLL PLAZA PROCEED AND TU ROAD PROCEED JOIN M31 OLD MAIN ROAD (DROP OFF) AND PROCEED AN TURN RIGHT TO BEREA ROAD JOIN WEST STREET AND TURN LEFT TO BRO	JRN LEF	TTO M1 RICHMOND ROAD OFF RAMP TURN LEFT TO RICHMOND RIGHT TO CROMPTON ROAD TURN LEFT TO M13 PROCEED AND
	PINETOWN ALTERNATIVE ROUTE: FROM UMZIMKULU TAXI RANK TURN RIG JOIN N3 TAKE M13 OFF RAMP PROCEED ON M13 TURN LEFT TO M31 OLD N LEFT TO M13 JOIN N3 PROCEED TURN RIGHT TO BEREA ROAD JOIN WEST THEATRE LANE TAXI RANK.	IAIN ROA	AD (DROP OFF PROCEED AND TURN RIGHT TO CROMPTON TURN
	RETURN ROUTE:FROM THEATRE LANE TAXI RANK JOIN WEST STREET TURN MARIAN HILL,PASS CAMPER DOWN TURN LEFT TO UMLAAS ROAD TURN LEUMZIMKHULU TAXI RANK.		
12.6	3100LL3100LI10047063 - UMZIMKULU - UMTATA		
	FROM UMZIMKULU TAXI RANK TURN RIGHT JOIN R56 PASS CLYDESDALE L RIETVLEI LOCATION AND HOSPITAL PROCEED AND TURN LEFT JOIN N2 PA THERE ARE DROP OFFS PROCEED AND PASS TSOLO BRANCH PROCEED F JOIN EAGLE STREET TO UMTATA MAIN TAXI RANK AND RETURN ON THE S.	SS MT. A	YLIFF PASS MT. FRERE. THERE ARE DROP OFFS, PASS QUMBU. RTH CREST CROSS UMTATA BRIDGE PROCEED AND TURN RIGHT.
12.7	3100LL3100LL00047956 - UMZIMKULU - RIETVLEI		
	FROM UMZIMKHULU TAXI RANK TURN RIGHT JOIN R56 PROCEED AND PAS PICK-UPS PASS STRAL HOEK BRANCH (DROP-OFF & PICK-UPS) PROCEED: KWAZULU AND SLOVAS (DROP-OFFS & PICK-UPS) PROCESS TO DUZE & S. MATUGULU BRIDGE, TO MLOZANA (DROP-OFFS & PICK-UPS) PROCEED AND & PICK-UPS) PROCEED & CROSS ELUCINGWENI BRIDGE TO KOKSHILL STO PICKUPS) PROCEED TO KWANKOSI STOP (DROP-OFFS & PICK-UPS) PROCE & PICK-UPS) PROCESS AND PASS KWANOBILA SCHOOL & RIETVLEI J.S.S. FERHAWUKA BRANCH TURN RIGHT TAXI RANK AND RETURN ON THE SAME	TO ELUT DAMOYI CROSS DP (DROF ESS & PA PROCEEL	HUMENI THERE ARE (DROP-OFFS & PICK UPS) PROCESS TO THERE ARE (DROP-OFFS & PICK-UPS) PROCEED AND CROSS IBL LOCATION TO ESIMPINTSHWENI & ESIHLAHLENI (DROP-OFFS P-OFF & PICKUPS) PROCEED TO KWANKOSI STOP (DROP-OFF & SS GRAVE YARD TO PHOLAPAKI & MAHOBE BRANCH (DROP-OFFS
12.8	3100LL31000500047954 - FROM UMZIMKHULU TAXI RANK TURN LEFT JOIN I HOPEWELL BRANCH AND TURN LEFT JOIN MARGARET STREET PASS IXOP TAXI RANK AND RETURN ONTHE ROUTE. N.B:THERE ARE PICK-UPS AND DROP-OFFS ALONG THE WAY.		



LGKZNG43-2023-JAN

**REGION: ALL** 

1)	Application	Number:	APP0148720
----	-------------	---------	------------

Applicant: GUEST SERVICES CC GEUST SERVICES CC ID NO. 1993/17266/23 Association: NOT AVAILABLE 3)

**Existing Licence Holder:** NOT APPLICABLE **ID NO.** NOT APPLICABLE 5)

7)

Vehicle Type: OTHER 9)

12.1

11)

Type of application: NEW OPERATING LICENCE

Region: ETHEKWENI AND ILEMBE

Gazette Number: LGKZNG43-2023-JAN 2)

**Applicant Address:** 4) 53 PARKMEAD AVENUE PHOENIX KWAZULU NATAL 4068

**Existing Licence Holder Address:** NOT APPLICABLE 6)

Operating Licence Number: NOTAVAILABLE 8)

1 X 0 (SEATED) 10)

KZPRERC2897186 - FROM 53 PARKMEAD AVENUE, PHOENIX TO PRE-ARRANGED PICK-UP POINT WITHIN THE PROVINCE OF KWAZULU NATAL AND RETURN.



LGKZNG43-2023-JAN

**REGION: ALL** 

Applicant: GUEST SERVICES CC GEUST SERVICES CC ID NO. 1993/17266/23 Association: NOT AVAILABLE 3)

**Existing Licence Holder:** NOT APPLICABLE **ID NO.** NOT APPLICABLE 5)

Type of application: NEW OPERATING LICENCE 7)

Vehicle Type: OTHER 9)

Region: ETHEKWENI AND ILEMBE 11)

Gazette Number: LGKZNG43-2023-JAN 2)

Applicant Address: 53 PARKMEAD AVENUE PHOENIX 4) KWAZULU NATAL 4068

**Existing Licence Holder Address:** NOT APPLICABLE 6)

Operating Licence Number: NOTAVAILABLE 8)

1 X 0 (SEATED) 10)

KZPRERC2897186 - FROM 53 PARKMEAD AVENUE, PHOENIX TO PRE-ARRANGED PICK-UP POINT WITHIN THE PROVINCE OF KWAZULU NATAL AND RETURN. 12.1



LGKZNG43-2023-JAN

**REGION: ALL** 

	O. C.	Flovince of Rwazulu-Natai		
1)	Application Nun	nber: APP0148747	2)	Gazette Number: LGKZNG43-2023-JAN
3)	Applicant: NA M ID NO. 75082354 Association: ES		4)	Applicant Address: PO BOX 2398 ESIKHAWINI 3887
5)	Existing Licence ID NO. 45032154	e <b>Holder:</b> TO BULUNGA 478081	6)	Existing Licence Holder Address: P O BOX 2346 EMPANGENI 3880
7)	Type of applicat	tion: NORMAL TRANSFER	8)	Operating Licence Number: LGKZN0703000474
9)	Vehicle Type: M	INIBUS	10)	1 X 15 (SEATED) + 0 (STANDING)
11)	Region: KING C	ETSHWAYO		
12.1	2207YW2207W30	00050655 - ESIKHAWINI (MPEMBENI) TO RICHARDS B	BAY	
	MPEMBENI (LEX PARKWAY), TUR	ON TEA ROOM), TURN BACK ALONG D887, STRAIGH	IT DOWN THE B1	RAIGHT ACROSS MDLEBE MPUMA ROBOTS ALONG D887 TO 0 (P106), PAST MADLANKALA, TURN RIGHT INTO R34 (JOHN ROSS LION BOULEVARD, THEN LEFT INTO TAXI CITY RANK
12.2	2207YW2207W30	00050647 - ESIKHAWINI TO RICHARDSBAY		
	DOWN THE B10		JOHN ROSS PAF	MDLEBE MPUMA (EAST), INTO MELONI (P106). CARRY STRAIGHT RKWAY), TURN LEFT WEST CENTRAL ARTERIAL CARRY STRAIGHT , RETURN ALONG THE SAME ROUTE.
12.3	2207YW2207XJ0	0050654 - ESIKHAWINI TO EMPANGENI LOT 63		
	PARKWAY), STR	AIGHT INTO MAIN ROAD, OFF LOADING AT SPEEDY,	TURN LEFT INTO	01567, TURN RIGHT INTO N2, LEFT INTO R34 (JOHN ROSS O PRESIDENT SWART AVENUE, OFF LOADING AT CENTRAL PARK, KI RANK EMPANGENI AND RETURN ALONG THE SAME ROUTE.
12.4	2207YW2207W30	00050648 - ESIKHAWINI TO RICHARDS BAY VIA ALTO	N	
	THE B10 (P106), THE ROAD, OFF RETURN. STRAI	PAST MADLANKALA, TURN RIGHT INTO R34 (JOHN F LOADING AT BUS STOP (MARINGINI), GHT ACROSS ALUMINA ALLEE, OFF LOADING AT AM	ROSS PARKWAY) IALGAMATED, EN	MPUMA (EAST), INTO MELONI (P106), CARRY ON STRAIGHT DOWN ), TURN RIGHT INTO ALUMINA ALLEE, 100 METRES AWAY FROM NGINE GARAGE, IKHWEZI DEPORT BELL, SHELL GARAGE, ZCBF, INTO TAXI RANK RICHARDSBAY, AND RETURN ALONG THE SAME
12.5	2207YW2207XJ0	0050650 - ESIKHAWINI TO EMPANGENI RAIL		
	R34 (JOHN ROS RANK, OFF LOAI STREET, THEN I TO EMPANGNI C	S PARKWAY), STRAIGHT INTO TANNER ROAD, OFF L DING THEN TURN INTO MAIN ROAD, TURN LEFT AND LEFT INTO LOT 63 TAXI RANK, TURN RIGHT INTO N2	OADING AT KEN RIGHT GRANTH (NGOYA X ROAD DB-RANK, TURN	RIGHT INTO TANNER ROAD, TURN LEFT INTO R34, RIGHT INTO
12.6	2207YW2207XJ0	0050657 - ESIKHAWINI (PORT DUNFORD) TO EMPAN	GENI	
	STRAIGHT TO M MADLANKAL, TU MOTORS, LEFT INTO LOT 63 TAX	IASONGO X ROADS, TURN LEFT NTO MDLEBE MPUN IRN LEFT INTO R34 (JOHN ROSS PARKWAY), TURN L IINTO B-RANK, BACK INTO MAIN ROAD, LEFT AND RIC XI RANK EMPANGNI, AND RETURN ALONG THE SAME	MA, RIGHT INTO I LEFT INTO TANNI GHT INTO GRAN	OM AND TURN BACK ALONG D537, TURN LEFT INTO D1597, MELONI (P106), CARRY STRAIGHT DOWNTHE B10 (P106), PAST ER ROAD, OFFLOADING AT KENTUCKY, POST OFFICE, EMRIC TAM HIGHWAY, TURN RIGHT INTO MAXWELL STREET, THEN LEFT
12.7	2207YW21004R1	0050659 - ESIKHAWINI TO DURBAN		

DEPART ESIKHAWINI RANK, CARRY STRAIGHT INTO D1567, TURN LEFT INTO N2 FREEWAY, CARRY ON STRAIGHT AND TURN RIGHT INTO ARGYLE ROAD, TURN LEFT INTO UMGENI ROAD, TURN RIGHT INTO LEOPOLD STREET, OFF LOADING AT DURBAN STATION, CARRY STRAIGHT TO MARKET STREET, OFF LOADING AT BEREA NEW MARKET DURBAN, RETURN ALONG THE SAME ROUTE.



# **GAZETTE**

LGKZNG43-2023-JAN

	Province of KwaZulu-Natal		
1)	Application Number: APP0148752	2)	Gazette Number: LGKZNG43-2023-JAN
3)	Applicant: EN MABUYANA ID NO. 7602285708083 Association: UMZIMKHULU TAXI OWNERS ASSOCIATION	4)	Applicant Address: P O BOX 175 UMZIMKULU 3297
5)	Existing Licence Holder: NOT APPLICABLE ID NO. NOT APPLICABLE	6)	Existing Licence Holder Address: NOT APPLICABLE
7)	Type of application: NEW OPERATING LICENCE	8)	Operating Licence Number: NOTAVAILABLE
9)	Vehicle Type: MINIBUS	10)	1 X 15 (SEATED) + 0 (STANDING)
11)	Region: HARRY GWALA		
12.1	3100LL21007710047955 - FROM UMZIMKULU TO DESTINATION :HARDIN CLYDESDALE PROCEED AND PASS IBISI TOWNSHIP PROCEED AND P. RIGHT TO RIETVLEI TAXI RANK AND HOSPITAL THERE ARE DROP-OFF TURN LEFT AT MAGALELA JOIN N2 DROP -OFF AND PICK-UPS PROCEES STREET PROCEED AND TURN LEFT JOIN FIELD STREET TO HARDING	ASS RIETVLE AND PICK-UF ED AND TURN	I SECONDARY SENIOR SECONDARY SCHOOL PROCEED AND TURN 'SS RETURN BACK AND TURN RIGHT JOIN R56 PROCEED ABND RIGHT JOIN MARCHISON STREET AND CROSS MASGRAVE
12.2	3100LL21009Z10047056 - FROM UMZIMKULU TAXI RANK TURN RIGHT JUPROCEED AND PASS RIETVLEI LOCATION PROCEED AND PASS NGQUPROCEED AND JOIN HOPE STREET TURN RIGHT JOIN DOWER STREET	JMARHENI JU	CTION PROCEED AND TURN RIGHT JOIN R56, PASS WIMPY
12.3	3100LL2100D510047050 - UMZIMKULU TO MATATIELE FROM UMZIMKULU TAXI RANK TURN RIGHT JOIN R56 PASS CLYDESDA TURN RIGHT JOIN R56 PASS WIMPY, PROCEED JOIN HOPE STREET PR JOIN MARKET STREET TO MATATIELE TAXI RANK AND RETURN ON TH	OCEED AND	TURN LEFT JOIN R56 PASS CEDAVILLE PROCEED AND TURN RIGHT
12.4	3100LL22068T10047952 - UMZIMKULU - PIETERMARITZBURG		
	FROM UMZIMKHULU TAXI RANK TURN LEFT JOIN R56 PASS IXOPO PR JOIN ALEXANDER PROCEED TURN LEFT JOIN CHIEF ALBERT STREET I JOIN BOSCHOF TURN LEFT TO SHOPRITE PIETERMARITZBURG TAXI R	PROCEED TU	RN RIGHT JOIN LANGALIBALELE STREET PROCEED TURN LEFT
12.5	3100LL2206LS10047062 - UMZIMKHULU TO DURBAN UMZIMKHULU TAXI RANK TURN LEFT JOIN R56 PROCEED PASS IXOPO N3 PASS CAMPERDOWN PASS MARIAN HILL TOLL PLAZA PROCEED AN ROAD PROCEED JOIN M31 OLD MAIN ROAD (DROP OFF) AND PROCEE TURN RIGHT TO BEREA ROAD JOIN WEST STREET AND TURN LEFT TO	ND TURN LEF D AND TURN	TTO M1 RICHMOND ROAD OFF RAMP TURN LEFT TO RICHMOND RIGHT TO CROMPTON ROAD TURN LEFT TO M13 PROCEED AND
	PINETOWN ALTERNATIVE ROUTE:FROM UMZIMKULU TAXI RANK TURN JOIN N3 TAKE M13 OFF RAMP PROCEED ON M13 TURN LEFT TO M31 O LEFT TO M13 JOIN N3 PROCEED TURN RIGHT TO BEREA ROAD JOIN W THEATRE LANE TAXI RANK.	LD MAIN ROA	D (DROP OFF PROCEED AND TURN RIGHT TO CROMPTON TURN
	RETURN ROUTE:FROM THEATRE LANE TAXI RANK JOIN WEST STREET MARIAN HILL,PASS CAMPER DOWN TURN LEFT TO UMLAAS ROAD TURUMZIMKHULU TAXI RANK.		
12.6	3100LL3100Ll10047063 - UMZIMKULU - UMTATA		
	FROM UMZIMKULU TAXI RANK TURN RIGHT JOIN R56 PASS CLYDESDA RIETVLEI LOCATION AND HOSPITAL PROCEED AND TURN LEFT JOIN N THERE ARE DROP OFFS PROCEED AND PASS TSOLO BRANCH PROCE JOIN EAGLE STREET TO UMTATA MAIN TAXI RANK AND RETURN ON T	I2 PASS MT. A ED PASS NO	YLIFF PASS MT. FRERE. THERE ARE DROP OFFS, PASS QUMBU. RTH CREST CROSS UMTATA BRIDGE PROCEED AND TURN RIGHT.
12.7	3100LL3100LL00047956 - UMZIMKULU - RIETVLEI		
	FROM UMZIMKHULU TAXI RANK TURN RIGHT JOIN R56 PROCEED AND PICK-UPS PASS STRAL HOEK BRANCH (DROP-OFF & PICK-UPS) PROCIK KWAZULU AND SLOVAS (DROP-OFFS & PICK-UPS) PROCESS TO DUZE MATUGULU BRIDGE, TO MLOZANA (DROP-OFFS &PICK-UPS) PROCEED & PICK-UPS) PROCEED & CROSS ELUCINGWENI BRIDGE TO KOKSHILL PICKUPS) PROCEED TO KWANKOSI STOP (DROP-OFFS & PICK-UPS) PROCES AND PASS KWANOBILA SCHOOL & RIETVLEI J.S PROCESS AND PASS KWANOBILA SCHOOL & RIETVLEI J.S ERHAWUKA BRANCH TURN RIGHT TAXI RANK AND RETURN ON THE SA	EED TO ELUT & S.DAMOYI AND CROSS L STOP (DROI ROCESS & PA S.S. PROCEEI	HUMENI THERE ARE (DROP-OFFS & PICK UPS) PROCESS TO THERE ARE (DROP-OFFS & PICK-UPS) PROCEED AND CROSS IBISI LOCATION TO ESIMPINTSHWENI & ESIHLAHLENI (DROP-OFFS P-OFF & PICKUPS) PROCEED TO KWANKOSI STOP (DROP-OFF & S GRAVE YARD TO PHOLAPAKI & MAHOBE BRANCH (DROP-OFFS
12.8	3100LL3100O500047954 - FROM UMZIMKHULU TAXI RANK TURN LEFT J HOPEWELL BRANCH AND TURN LEFT JOIN MARGARET STREET PASS TAXI RANK AND RETURN ONTHE ROUTE. N.B.THERE ARE PICK-UPS AND DROP-OFFS ALONG THE WAY.		



LGKZNG43-2023-JAN

1)	Application Number: APP0148771	2)	Gazette Number: LGKZNG43-2023-JAN
3)	Applicant: HSS GUMEDE	4)	Applicant Address:
	ID NO. 7506155658080 Association: STANGER TAXI OWNERS ASSOCIATION		P.O. BOX 4555 KWADUKUZA
	The state of the s		STANGER
			4450
_,	Existing Licence Holder: NOT APPLICABLE	6)	4450 Existing Licence Holder Address:
5)	ID NO. NOT APPLICABLE	6)	NOT APPLICABLE
	Torre of any lighting NEW ODERATING LIGHNOR		On south and the same Alexandre and NOTAVALLADI.
7)	Type of application: NEW OPERATING LICENCE	8)	Operating Licence Number: NOTAVAILABLE
9)	Vehicle Type: MINIBUS	10)	1 X 15 (SEATED) + 0 (STANDING)
11)	Region: ILEMBE		
12.1	22027Q2201EM10191823 - STANGER TO MANGUZI FROM STANGER TAXI RANK AT THE CORNER OF CATO STREET AND BALCO	MID OTD	EET TUDN LEET INTO BALCOMD STREET TUDN DICHT INTO
	GLEDOWMILL ROAD, TURN LEFT INTO R102 PASSING MANDINI, GINGINDLO		
	PASS MTUNZINI, PASS EMPANGENI USING R102 JOIN N2 TO MTUBATUBA PA	ASS HLU	HLUWE, PASS MKHUZE, TURN RIGHT INTO P522/1 PASS JOZINI
	PROCEED AND TURN RIGHT INTO P55/2 PROCEED TO OPHONDWENI AND IMANGUZI THEN TURN RIGHT INTO MANGUZI TAXI RANK (DROP OFF AND PIC		
12.2	22027Q2202HJ00191826 - STANGER TO BALLITO BAY.		,
	FROM STANGER TAXI RANK AT THE CORNER OF CATO AND BALCOMB STRI ROAD, TURN RIGHT INTO R102 PASS NTSHAWINI, MELLVILLE, GROUTVILLE	EET, TUF	RN LEFT INTO BALCOMB STREET , TURN RIGHT INTO GLEDOWMILL
	SHAKASKRAAL RAILWAY STATION ( PICK AND DROP) PROCEED AND TURN	LEFT IN	TO SALT ROCK ROAD CROSS N2 FREEWAY PROCEED PASS
	SIZANI SCHOOL, PASS SHELL GARAGE, PASS SALT ROCK HOTEL ,JOIN DOL PROCEED AND TURN RIGHT INTO COMPENSATION BEACH BOULEVARD RO	PHIN CF	RESCENT ROAD JOIN OCEAN DRIVE, JOIN DOLPHIN CRESCENT
	PICK UP PASSENGERS), RETURN USING COMPENSATION BEACH ROAD, TU	JRN LEF	T TO JOIN HAWKINS ROAD, LEFT INTO BALLITO DRIVE PASS
	CALTEX GARAGE PROCEED TO A TRAFFIC CIRCLE AND TURN LEFT INTO BATTO STANGER TAXI RANK USING BALLITO DRIVE TURN LEFT TO JOIN N2 PRO		
	PASS UMHLALI POLICE STATION, PASS STANGER POLICE STATION JOIN AL	BERT LU	JTHULI STREET, TURN RIGHT INTO BALCOMB STREET AND TURN
	LEFT INTO STANGER TAXI RANK ( DROP OFF AND PICK UP PASSENGERS).		
12.3	22027Q22068T10191820 - STANGER TO PIETERMARITZBURG.		
	FROM STANGER TAXI RANK RIGHT AT THE CORNER OF CATO AND BALCOM		
	STREET, TURN RIGHT INTO MAHTMA GHANDI STREET WHICH BECOMES AL AND PROCEED WITH R74 PROCEED AND TURN LEFT INTO R33 PROCEED PA		
	LEFT TO BHAMBATHA ROAD WHICH BECOMES DR CHOTA MOTALA ROAD B	ECOMIN	G CHURCH STREET TURN LEFT TO PIETERMARITZBURG TAXI
	RANK (DROP OFF AND PICK UP PASSENGERS TO STANGER TAXI RANK USI	NG THE	SAME ROUTE).
12.4	22027Q2206W100191815 - STANGER TO DARNALL		
	FROM STANGER TAXI RANK AT THE CORNER OF CATO STREET AND BALCO		
	GLEDOWMILL ROAD, TURN LEFT INTO R102 TURN LEFT INTO D159 CROSS F RIGHT, CROSS A BRIDGE TOWARDS HULLET SUGARMILL DROP OFF AND PI		
	IN DARNALL.		A SECTION OF THE SECT
12.5	22027Q2209QU10191818 - STANGER TO MANDENI.		
	FROM STANGER TAXI RANK AT THE CORNER OF CATO AND BALCOMB STRI		
	ROAD, TURN LEFT TO JOIN R102 PROCEED PASSING NEWGEUDELAND, DAI PROCEED AND TURN RIGHT INTO P459 PROCEED AND TURN LEFT AT THE		
	DROP OFF PASSENGERS AND PICK UP PASSENGERS TO STANGER TAXI RA		
12.6	22027Q220HJ00197122 - STANGER TO BALLITO BAY.		
	FROM STANGER TAXI RANK AT THE CORNER OF CATO AND BALCOMB STRI	EET THE	RN LEET INTO BALCOMB STREET. TURN RIGHT INTO GLEDOWMILL
	ROAD, TURN RIGHT INTO R102 PASS NTSHAWINI, MELLVILLE, GROUTVILLE	STÁRT F	PICKING UP AND DROPPING OFF AT ETETE PROCEED TO
	SHAKASKRAAL RAILWAY STATION ( PICK AND DROP) PROCEED AND TURN SIZANI SCHOOL, PASS SHELL GARAGE, PASS SALT ROCK HOTEL ,JOIN DOL	LEFT IN	TO SALT ROCK ROAD CROSS N2 FREEWAY PROCEED PASS RESCENT ROAD JOIN OCEAN DRIVE JOIN DOLPHIN CRESCENT
	PROCEED AND TURN RIGHT INTO COMPENSATION BEACH BOULEVARD RO	AD PRO	CEED AND TURN INTO TAXI STOP NEXT TO SPAR (DROP OFF AND
	PICK UP PASSENGERS), RETURN USING COMPENSATION BEACH ROAD , TU CALTEX GARAGE PROCEED TO A TRAFFIC CIRCLE AND TURN LEFT INTO BA	JRN LEF ALLITO B	T TO JOIN HAWKINS ROAD, LEFT INTO BALLITO DRIVE PASS BUSINESS PARK ( DROP OFF AND PICK UP PASSENGERS) RETURN
	TO STANGER TAXI RANK USING BALLITO DRIVE TURN LEFT TO JOIN N2 PRO	OCEED T	URN LEFT TO JOIN SALT ROCK ROAD, TURN RIGHT TO JOIN R102
	PASS UMHLALI POLICE STATION, PASS STANGER POLICE STATION JOIN AL LEFT INTO STANGER TAXI RANK ( DROP OFF AND PICK UP PASSENGERS).	REKT LL	JIHULI STREET, TURN RIGHT INTO BALCOMB STREET AND TURN
12.7	KZNNRCBC601NS112332 - STANGER TO NTSHAWINI		
	FROM STANGER TAXI RANK TURN RIGHT TO BALCOMB STREET TURN LEFT		
	STATION JOIN R102 TURN RIGHT AT GLEDOW CROSSING AND TURN RIGHT PICK PASSENGERS AND RETURN TO STANGER TAXI RANK ON THE SAME.	INTONI	SHAWINI AREA THEN LEFT AT MAGANGA COTTAGE TO DROP AND
12.8	KZNNRCBC601NS112363 - STANGER TO THEMBENI ONE		
	FROM STANGER TAXI RANK TURN LEFT TO BALCOMB STREET TURN RIGHT		
	INTO D226 AT THEMBENI ONE (MJOSTY STOP) TO DROP OFF AND PICK UP I ROUTE.	ASSEN	GERS AND RETURN TO STANGER TAXI HANK ON THE SAME
12.9	KZNNRCBC601NS112394 - STANGER TO GLEDOW MILL		
	FROM STANGER TAXI RANK TURN LEFT TO BALCOMB STREET TURN RIGHT		
	MILL ROAD PASSING GLEDOW SUGAR MILL DROP OFF PASSENGERS TO GL PROCEED TO GLEDOW MILL MINI MARKET AND DROP OFF AND PICK UP PA		
12.10	KZNNRCBC601NS112425 - STANGER TO BLYTHEDALE BEACH		
	FROM STANGER TAXI RANK TURN LEFT INTO BALCOMB STREET, RIGHT INT		
10.44	PROCEED TO BLYTHEDALE BEACH TO DROP OFF AND PICK UP PASSENGE	HS AND	RETURN TO STANGER TAXI HANK ON THE SAMEROUTE.
12.11	KZNNRCBC601NS112456 - STANGER TO NEWGEELERLAND FROM STANGER TAXI RANK LEFT BALCOMB STREET, TURN RIGHT TO GLED		
	GEELERLAND AND DROP OFF AND PICK UP PASSENGERS AND RETURN TO		



LGKZNG43-2023-JAN

12.12	KZNNRCBC601NS112487 - STANGER TO SHAKAVILLE FROM STANGER TAXI RANK TURN LEFT TO BALCOMB STREET TURN LEFT INTO GLEDOW MILL RAOD TURN RIGHT INTO KING SHAKA, TURN LEFT INTO MAHATMA GANDI ROAD TURN RIGHT INTO CATO STREET ALONG SHAKAVILLE, DROP OFF PASSENGER AND PICK UP TURN LEFT TO BAUHINIA RIGHT INTO SHAKAVILLE STREET LEFT TO SCHOOL STREET LEFT TO MDIMA RIGHT TO MAFAVUKE, RIGHT TO NOBAMBA RIGHT TO MFECANE AND DROP OFF AND PICK UP PASSENGERS AND RETURN TO STANGER TAXI RANK ON THE SAME ROUTE.
12.13	KZNNRCBC601NS112518 - STANGER TO LINDELANI FROM STANGER TAXI RANK RIGHT INTO BALCOMB STREET LEFT INTO GLEDMILL ROAD, TURN RIGHT INTO KING SHAKA PROCEED INTO DOESBURG ROAD, LEFT INTO LINDELANI ROAD DROP OFF AND PICK UP PASSENGERS AND RETURN TO STANGER TAXI RANK ON THE SAME ROUTE.
12.14	KZNNRCBC601NS112549 - STANGER TO DORINGKOP FROM STANGER TAXI RANK RIGHT INTO BALCOMB STREET LEFT INTO GLEDOMILL ROAD, TURN RIGHT INTO KING SHAKA ROAD PROCEED ALONG DOESBURGH ROAD, TURN LEFT TO P10 PASS SHAKAMBULA PASS EMPUMELELO CLINIC LEFT INTO DORINGKOP DROP AND PICK UP PASSENGERS AND RETURN ON TO STANGER TAXI RANK ON THE SAME ROUTE.
12.15	KZNNRCBC601NS112580 - STANGER TO CHARLOTEDALE FROM STANGER TAXI RANK, TURN RIGHT INTO GLEDOW MILL ROAD, TURN RIGHT INTO R102 PROCEED ALONG R102,, TURN LEFT AND PASS GROUTVILLE CLINIC PASS ALDENVILLE PRIMARY SCHOOL PASS THE CHARLOTEDALE RAILWAY STATION, TURN LEFT TO CHARLOTEDALE INFORMAL SETTELMENT, PICK UP AND DROP PASSENGERS AND RETURN TO STANGER TAXI RANK ON THE SAME ROUTE.
12.16	KZNNRCBC601NS112611 - STANGER TO CRANBROOK FROM STANGER TAXI RANK RIGHT TO BALCOMB STREET LEFT TO CHIEF ALBERT STREET PROCEED PASSING STANGER POLICE STATION, TURN RIGHT TO R102 PASSING CRANBROOK ROAD PROCEED ALONG CRANBOOK ROAD AND PASS ZILUNGISELE PRIOMARY SCHOOL AND MGIGIMBE PRIMARY SCHOOL BOTH ON THE LEFT AND AT CRANBROOK PICK AND DROP PASSENGERS AND RETURN TO STANGER TAXI RANK ON THE SAME ROUTE.
12.17	KZNNRCBC601NS112642 - STANGER TO GROUTVILLE FROM STANGER TAXI RANK TURN RIGHT TO BALCOMB STREET AND LEFT TO ALBERT LUTHULI STREET JOIN R102 PROCEED AND TURN RIGHT TO NOKUKHANYA LUTHULI STREET PASS LUTHULI MUSEUM, TURN LEFT AT THE T JUNCTION PASS THE GRAVE YARD AT MELANDA TO DROP OF AND PICK UP PASSENGERS AND RETURN TO STANGER TAXI RANK ON THE SAME ROUTE.
12.18	KZNNRCBC601NS112673 - STANGER TO ETHEMBENI TWO FROM STANGER TAXI RANK TURN LEFT TO BALCOMB TURN, RIGHT TO GLEDOW MILL ROAD, LEFT TO R102 TURN RIGHT TO JOIN R74 PROCEED STRAIGHT UNTIL YOU JOIN N2 SOUTH FREEWAY PROCEED AND TURN TO THE FIRST LEFT TURN OFF, TURN RIGHT TO D226 AND CROSS OVER N2 FREEWAY, TURN TO THE FIRST RIGHT PALM LAND PASSING B&B TO ETHEMBENI TWO DROP OFF AND PICK UP PASSENGERS AND RETURN TO STANGER TAXI RANK ON THE SAME ROUTE
12.19	KZNNRCBC601NS112704 - STANGER TO TINLEY MANOR FROM STANGER TAXI RANK LEFT INTO BALCOMB STREET TURN LEFT INTO CHIEF ALBERT LUTHULI STREET PROCEED PASSING STANGER POLICE STATION TURN RIGHT TO JOIN R102 TURN LEFT TINLEY MANOR ROAD PASS UNDERNEATH THE BRIDGE PROCEED STRAIGHT TO TINLEY MANOR PICK UP AND DROP OFF AND PICK UP PASSENGERS AND RETURN TO STANGER TAXI RANK ON THE SAME ROUTE.
12.20	KZNNRCBC601NS112735 - STANGER TO EMPANGENI FROM STANGER TAXI RANK TURN LEFT TO BALCOMB STREET TURN RIGHT TO GLEDOW MILL TURN LEFT TO R102 NORTH, PROCEED STRAIGHT UNTIL TURN LEFT TO R34 TURN RIGHT TO UNNAMED ROAD AFTER MAXWELL TURN RIGHT TO COMMERCIAL ROAD AND TURN RIGHT INTO EMPANGENI B RANK. DROP OF AND PICK UP PASSENGERS AND RETURN TO STANGER TAXI RANK ON THE SAME ROUTE.
12.21	KZNNRCBC601NS112797 - STANGER TO MTUBATUBA FROM STANGER TAXI RANK LEFT ONTO BALCOMB STREET TURN RIGHT INTO GLEDOW MILL ROAD LEFT INTO R102 RIGHT INTO R74 PROCEED TO JOIN N2 NORTH FREEWAY PASS MTHUNZINI TOLL PLAZA, PROCEED UNTIL TURN RIGHT TO JOIN TO JOIN R618 TURN LEFT TO INYATHI ROAD AND TURN RIGHT INTO MTUBATUBA TAXI RANK, DROP OFF AND PICK UP RETURN TO STANGER TAXI RANK ON THE SAME ROUTE.
12.22	KZNNRCBC601NS112828 - STANGER TO ASHVILLE / MADUNDUBE FROM STANGER TAXI RANK TURN LEFT INTO BELCOMB STREET TURN LEFT TO GLEDOW MILL TURN RIGHT INTO KING SHAKA STREET TURN LEFT INTO R74 PASS STANGER KEARSENEY, DROP OFF PASSENGERS PASS KWANYONGO SPAZA SHOP AT MADUNDUBE AND DROP OF PASSENGERS TURN LEFT TO GLENDALE ROAD PASSING NYASENI STORE TO EMKHAMBINI STOP AT MADUNDUBE, DROP OFF AND PICK UP AT RETURN TO STANGER TAXI RANK ON THE SAME ROUTE.
12.23	KZNNRCBC601NS112890 - STANGER TO SANSOSI FROM STANGER TAXI RANK LEFT TO BALCOMB STREET TURN LEFT TO GLEDOW MILL ROAD, TURN RIGHT TO KING SHAKA ROAD PROCEED ALONG DOESBURG ROAD TURN LEFT TO SANSOSI PICK UP AND DROP OFF PASSENGERS AND RETURN TO STANGER TAXI RANK ON THE SAME ROUTE.
12.24	KZNNRCBC601NS112921 - STANGER TO DRIEFONTEIN FROM STANGER TAXI RANK, RIGHT BALCOMBE STREET, TURN LEFT TO CHIEF ALBERT LUTHULI STREET PROCEED PASSING STANGER POLICE STATION, TURN RIGHT TO R102 PROCEED ALONG R102, TURN RIGHT ON COMPENSATION ROAD PROCEED TO DRIEFONTEIN TAXI RANK DROP AND PICK UP PASSENGERS AND RETURN TO STANGER TAXI RANK ON THE SAME ROUTE.
12.25	KZNNRCBC601NS112952 - STANGER TO SHEFIELD FROM STANGER TAXI RANK TURN LEFT TO BALCOMB STREET TURN RIGHT TO GLEDOW MILL ROAD PROCEED AND TURN RIGHT TO JOIN R102 ALONG R102 TURN LEFT SALT ROCK ROAD AND CROSSOVER N2 FREEWAY INTO SHEFIELD BEACH ROAD PROCEED SHEFIELD BEACH ROAD DROP OFF PASSENGERS PASSING CBD TO BP GARAGE TO SHEFIELD BEACH DROP OFF AND PICK UP PASSENGERS AND RETURN TO STANGER TAXI RANK ON THE SAME ROUTE.
12.26	KZNNRCBC601NS112983 - STANGER TO GREYTOWN FROM STANGER TAXI RANK TURN LEFT INTO BELCOMB STREET TURN LEFT INTO GLEDOW MILL ROUTE, RIGHT INTO KING SHAKA STREET LEFT INTO R74, PROCEED AND TURN LEFT INTO DURBAN STREET INTO GREYTOWN TAXI RANK DROP OFF AND PICK UP PASSENGERS RETURN TO STANGER TAXI RANK ON THE SAME ROUTE.
12.27	KZNNRCBC601NS113076 - STANGER TO TETE FROM STANGER TAXI RANK TURN INTO BALCOMB STREET TURN LEFT INTO CHIEF ALBERT LUTHULI PROCEED PASSING STANGER POLICE STATION TURN RIGHT R102 PROCEED TUR4 RIGHT TETE TOWNSHIP DROP OFF AND PICK UP PASSENGER AND RETURN TO STANGER TAXI RANK ON THE SAME ROUTE.
12.28	KZNNRCBC601NS113138 - STANGER TO SHOMBELA FROM STANGER TAXI RANK TURN INTO BALCOMB STREET TURN LEFT INTO CHIEF ALBERT STREET PASSING STANGER POLICE STATION TURN INTO R102 TURN RIGHT TO ZIHLABATHINI PASSING LLOYD SCHOOL TURN LEFT PROCEED TO SHOMBELA TOWNSHIP DROP OFF AND PICK UP PASSENGER AND RETURN TO STANGER TAXI RANK ON THE SAME ROUTE.
12.29	KZNNRCBC601NS113169 - STANGER TO NKOBONGO FROM STANGER TAXI RANK TURN INTO BALCOMB STREET TURN LEFT INTO CHIEF ALBERT STREET PASSING STANGER POLICE STATION TURN INTO R102 TURN RIGHT INTO CEMETERY ROAD PROCEED TO NKOBONGO TOWNSHIP DROP OFF AND PICK UP PASSENGER AND RETURN TO STQANGER TAXI RANK ON THE SAME ROUTE.
12.30	KZNNRCBC601NS113200 - STANGER TO SHAKASKRAAL (NKOBONGO) FROM STANGER TAXI RANK TURN INTO BALCOMB STREET TURN LEFT INTO CHIEF ALBERT STREET PASSING STANGER POLICE STATION TURN INTO R102 INTO SHAKASKRAAL CBD TURN RIGHT INTO SCHOOL ROAD PROCEED TO NKOBONGO TOWNSHIP DROP OFF AND PICK UP PASSENGER AND RETURN TO STANGER TAXI RANK ON THE SAME ROUTE.



# GAZETTE LGKZNG43-2023-JAN

12.31	KZNNRCBC601NS113231 - STANGER TO GROUTVILLE FROM STANGER TAXI RANK TURN INTO BALCOMB STREET TURN LEFT INTO CHIEF ALBERT STREET PASSING STANGER POLICE STATIONTURN RIGHT TO JOIN R102 PASSING NONHLEVU HIGH SCHOOL AT GROUTVILLE DROP OFF AND PICK UP PASSENGER AND TURN RIGHT TO D393 AT GROUTVILLE DROP OFF AND PICK UP PASSENGERS AND RETURN TO STANGER TAXI RANK ON THE SAME ROUTE.
12.32	KZNNRCBC601NS113417 - STANGER TO NYATHIKAZI FROM STANGER TAXI RANK TURN INTO BALCOMB STREET TURN RIGHT GELDOW MILL ROAD, TURN LEFT INTO R102, TURN LEFT TO DARNALL ROAD, TURN LEFT AND PROCEED NYATHIKAZI PROCEED TO NYATHIKAZI DROP OFF AND PICK UP PASSENGER AND RETURN TO STANGER TAXI RANK ON THE SAME ROUTE
12.33	KZNNRCBC601NS113479 - STANGER TO HLOMENDLINI.
	FROM STANGER TAXI RANK TURN LEFT INTO BALCOMB STREET TURN RIGHT INTO GLEDOW MILL ROAD, TURN LEFT INTO R102 PROCEED, TURN LEFT BDWOOD ROAD PASS BP GARAGE PROCEED HLOMENDLINI TOWNSHIP DROP OF AND PICK UP PASSENGERS AND RETURN TO STANGER TAXI RANK ON THE SAME ROUTE.

4)



**REGION: ALL** 

**Application Number:** APP0148794

Applicant: ML MBHELE 3) ID NO. 5802265748081 Association: NOT AVAILABLE

Existing Licence Holder: NOT APPLICABLE 5)

**ID NO. NOT APPLICABLE** 

Vehicle Type: MINIBUS 9)

11) 12.1

Type of application: NEW OPERATING LICENCE 7)

Region: UMGUNGUNDLOVU

KZPRERC2896647 - SCHOLARS AND THEIR PERSONAL EFFECTS:

340404 EMBUMBANE TO LANGSIDE SCHOOL

I AM STARTING FROM MY HOME EMBUMBANE 340404 TAKE A RIGHT AND JOIN DL- L23 ROAD, GO STRAIGHT TILL I REACH HHEMU HHEMU PRIMARY
SCHOOL, I CONTINUE GOING STRAIGHT TILL I PASS THE CHIEF'S HOUSE AT KWANGCOBO, KEEP GOING STRAIGHT AND PASS GOBINDLOVU
SECONDARY SCHOOL ON YOUR LEFT, AFTER PASSING THIS HIGH SCHOOL YOU WILL REACH KWAMANYOSI TARVEN AND TAKE A LEFT TO JOIN
SEVONTEIN ROAD DLT24 AND KEEP ON GOING STRAIGHT AND PASS NKABBIN PRIMARY SCHOOL, KEEP GOING STRAIGHT TILL YOU REACH
LANGALAKHE HIGH SCHOOL ON YOUR RIGHT, CONTINUE GOING STRAIGHT TILL YOU REACH RAILWAY LINE AND I PICK UP 1 LEARNER FROM THERE
AND GO STRAIGHT, I WILL REACH JOKO TARVEN AND TAKE LEFT TO JOIN SONGONZIMA ROAD AND GO STRAIGHT TILL I PASS BIG MNCWABE'S
HOUSE AND THERE I TAKE 3 LEARNERS AT NGCOBO'S HOUSE AND KEEP GOING STRAIGHT TILL I REACH SONGONZIMA PRIMARY SCHOOL AND PICK
UP 2 LEARNERS OVER THERE, KEEP GOING STRAIGHT AND PASS MNCWABE HOUSE AND PICK UP 5 LEARNERS THERE AND CONTINUE GOING
STRAIGHT TILL I PASS GOIBA HOUSE, I WILL REACH AND PASS SKOBHO TUCKSHOP AND KEEP GOING STRAIGHT THEN TAKE RIGHT WHICH I JOIN
NCWADI ROAD AND GO STRAIGHT TILL I REACH BULWER ROAD AND CROSS THE ROAD THEN I WILL REACH LANGSIDE SCHOOL OF WHICH THAT IS
WHERE I DROP ALL THE LEARNERS.

WHERE I DROP ALL THE LEARNERS.

LGKZNG43-2023-JAN

**Applicant Address: ELANDSKOP** 3226

**Existing Licence Holder Address:** NOT APPLICABLE 6)

Operating Licence Number: NOTAVAILABLE 8)

1 X 15 (SEATED) + 0 (STANDING) 10)



# **GAZETTE**

LGKZNG43-2023-JAN

**REGION: ALL** 

1)	Application Number: APP0148804	2)	Gazette Number: LGKZNG43-2023-JAN
3)	Applicant: J GOVENDER ID NO. 8411235263085 Association: DOLPHIN COAST TAXI OWNERS ASSOCIATION	4)	Applicant Address: P O BOX 57 SHAKASKRAAL 4430
5)	Existing Licence Holder: NOT APPLICABLE ID NO. NOT APPLICABLE	6)	Existing Licence Holder Address: NOT APPLICABLE
7)	Type of application: NEW OPERATING LICENCE	8)	Operating Licence Number: NOTAVAILABLE
9)	Vehicle Type: MINIBUS	10)	1 X 15 (SEATED) + 0 (STANDING)
11)	Region: ILEMBE		
12.1	2100JU2206LS10047557 - SHAKASKRAAL - TONGAAT BALLITO VIA SHAKASKRAAL TO TONGAAT FROM BALLITO BUSINESS PARK TAXI RANK (PICK UP PASSENGERS) JOIN R UMHLALI,SHAKAHEAD,COMPENSATION AND FRASERS AND DROPPING OFF ROUTE TO FRASERS,SHAKASHEAD,COMPENSATION,UMHLALI, SHAKASKRA	IN TOW	N CENTRE AT TONGAAT TAXI RANK AND RETURN ALONG SAME
12.2	2206LS22027Q10047560 - BALLITO TO STANGER FROM BALLITO BUSINESS PARK TAXI RANK (PICK & DROP), ZIMBALI ENTRA OCEAN DRIVE, SHEFFIELD DRIVE,MR474,N2 TO SHAKA'S HEAD,R102,UMHLA TOWNSHIP, GLENDALE,R102 TO ETETE TOWNSHIP, SHAVIN'S TRANING STO TO BALLITO BUSINESS PARK TAXI RANK.	ALI VİLLA	IGE,R102 TO SHAKA KRAAL, NKOBONGO
12.3	2206LS2206LS00047558 - BALLITO TO TONGAAT FROM BALLITO BUSINESS PARK, NORTH ALONG N2,MR474,SHEFFIELD DRIV BALLITO DRIVE,M4 SOUTH, ZIMBALI(PICK AND DROP) AND FINALLY ALONG RETURN ALONG THE SAME ROUTE.		
12.4	2206LS2206LS00047561 - BALLITO TO DURBAN FROM BALLITO BUSINESS PARK TAXI RANK,PICK UP,ALONG M4 SOUTH,ZIM SAME ROUTE TO BALLITO BUSINESS PARK.	BALI (PI	CK UP) TO DURBAN CITY CENTRE PICK UP AND RETURN ALONG
12.5	2206LS2206LS00047563 - BALLITO TO EMPANGENI FROM BALLITO BUSINESS PARK TAXI RANK, M4 NORTH,DIRECT TO TAWA R BALLITO BUSINESS PARK.	OAD,R3	4, TO "A" TAXI RANK DROPPING OFF ONLY AND RETURN EMPTY TO
12.6	2206LS2206LS00047564 - BALLITO TO DRIEFONTEIN FROM BALLITO BUSINESS PARK TAXI RANK, PICK UP, SHAKASKRAAL TAXI R SAME ROUTE TO BALLITO BUSINESS PARK TAXI RANK.	RANK TO	DRIEFONTEIN (DROP OFF AND PICK UP) AND RETURN ALONG



# **GAZETTE**

LGKZNG43-2023-JAN

**REGION: ALL** 

1)	Application Number: APP0148811	2)	Gazette Number: LGKZNG43-2023-JAN
3)	Applicant: DD LYNN ID NO. 7812065283088 Association: DOLPHIN COAST TAXI OWNERS ASSOCIATION	4)	Applicant Address: PO BOX 864 UMHLALI 4390
5)	Existing Licence Holder: NOT APPLICABLE ID NO. NOT APPLICABLE	6)	Existing Licence Holder Address: NOT APPLICABLE
7)	Type of application: NEW OPERATING LICENCE	8)	Operating Licence Number: NOTAVAILABLE
9)	Vehicle Type: MINIBUS	10)	1 X 15 (SEATED) + 0 (STANDING)
11)	Region: ILEMBE		
12.1	2100JU2206LS10047557 - SHAKASKRAAL - TONGAAT BALLITO VIA SHAKASKRAAL TO TONGAAT FROM BALLITO BUSINESS PARK TAXI RANK (PICK UP PASSENGERS) JO UMHLALI,SHAKAHEAD,COMPENSATION AND FRASERS AND DROPPING ROUTE TO FRASERS,SHAKASHEAD,COMPENSATION,UMHLALI, SHAKAS	OFF IN TOW	IN CENTRE AT TONGAAT TAXI RANK AND RETURN ALONG SAME
12.2	2206LS22027Q10047560 - BALLITO TO STANGER FROM BALLITO BUSINESS PARK TAXI RANK (PICK & DROP), ZIMBALI ENT OCEAN DRIVE, SHEFFIELD DRIVE,MR474,N2 TO SHAKA'S HEAD,R102,UM TOWNSHIP, GLENDALE,R102 TO ETETE TOWNSHIP, SHAVIN'S TRANING S TO BALLITO BUSINESS PARK TAXI RANK.	IHLALI VİLL	AGE,R102 TO SHAKA KRAAL, NKOBONGO
12.3	2206LS2206LS00047558 - BALLITO TO TONGAAT FROM BALLITO BUSINESS PARK, NORTH ALONG N2,MR474,SHEFFIELD I BALLITO DRIVE,M4 SOUTH, ZIMBALI(PICK AND DROP) AND FINALLY ALOI RETURN ALONG THE SAME ROUTE.		
12.4	2206LS2206LS00047561 - BALLITO TO DURBAN FROM BALLITO BUSINESS PARK TAXI RANK,PICK UP,ALONG M4 SOUTH, SAME ROUTE TO BALLITO BUSINESS PARK.	ZIMBALI (PI	CK UP) TO DURBAN CITY CENTRE PICK UP AND RETURN ALONG
12.5	2206LS2206LS00047563 - BALLITO TO EMPANGENI FROM BALLITO BUSINESS PARK TAXI RANK, M4 NORTH,DIRECT TO TAW BALLITO BUSINESS PARK.	/A ROAD,R3	34, TO "A" TAXI RANK DROPPING OFF ONLY AND RETURN EMPTY TO
12.6	2206LS2206LS00047564 - BALLITO TO DRIEFONTEIN FROM BALLITO BUSINESS PARK TAXI RANK, PICK UP, SHAKASKRAAL TA SAME ROUTE TO BALLITO BUSINESS PARK TAXI RANK.	XI RANK TO	D DRIEFONTEIN (DROP OFF AND PICK UP) AND RETURN ALONG



# **GAZETTE**

LGKZNG43-2023-JAN

**REGION: ALL** 

1)	Application Number: APP0148813	2)	Gazette Number: LGKZNG43-2023-JAN
3)	Applicant: DD LYNN ID NO. 7812065283088 Association: DOLPHIN COAST TAXI OWNERS ASSOCIATION	4)	Applicant Address: PO BOX 864 UMHLALI 4390
5)	Existing Licence Holder: NOT APPLICABLE ID NO. NOT APPLICABLE	6)	Existing Licence Holder Address: NOT APPLICABLE
7)	Type of application: NEW OPERATING LICENCE	8)	Operating Licence Number: NOTAVAILABLE
9)	Vehicle Type: MINIBUS	10)	1 X 15 (SEATED) + 0 (STANDING)
11)	Region: ILEMBE		
12.1	2100JU2206LS10047557 - SHAKASKRAAL - TONGAAT BALLITO VIA SHAKASKRAAL TO TONGAAT FROM BALLITO BUSINESS PARK TAXI RANK (PICK UP PASSENGERS) JOI UMHLALI,SHAKAHEAD,COMPENSATION AND FRASERS AND DROPPING ( ROUTE TO FRASERS,SHAKASHEAD,COMPENSATION,UMHLALI, SHAKAS	OFF IN TOW	IN CENTRE AT TONGAAT TAXI RANK AND RETURN ALONG SAME
12.2	2206LS22027Q10047560 - BALLITO TO STANGER FROM BALLITO BUSINESS PARK TAXI RANK (PICK & DROP), ZIMBALI ENT OCEAN DRIVE, SHEFFIELD DRIVE,MR474,N2 TO SHAKA'S HEAD,R102,UM TOWNSHIP,GLENDALE,R102 TO ETETE TOWNSHIP, SHAVIN'S TRANING S TO BALLITO BUSINESS PARK TAXI RANK.	HLALI VİLL	AGE,R102 TO SHAKA KRAAL, NKOBONGO
12.3	2206LS2206LS00047558 - BALLITO TO TONGAAT FROM BALLITO BUSINESS PARK, NORTH ALONG N2,MR474,SHEFFIELD D BALLITO DRIVE,M4 SOUTH, ZIMBALI(PICK AND DROP) AND FINALLY ALOI RETURN ALONG THE SAME ROUTE.		
12.4	2206LS2206LS00047561 - BALLITO TO DURBAN FROM BALLITO BUSINESS PARK TAXI RANK,PICK UP,ALONG M4 SOUTH, SAME ROUTE TO BALLITO BUSINESS PARK.	ZIMBALI (PI	CK UP) TO DURBAN CITY CENTRE PICK UP AND RETURN ALONG
12.5	2206LS2206LS00047563 - BALLITO TO EMPANGENI FROM BALLITO BUSINESS PARK TAXI RANK, M4 NORTH,DIRECT TO TAW BALLITO BUSINESS PARK.	'A ROAD,R3	14, TO "A" TAXI RANK DROPPING OFF ONLY AND RETURN EMPTY TO
12.6	2206LS2206LS00047564 - BALLITO TO DRIEFONTEIN		
	FROM BALLITO BUSINESS PARK TAXI RANK, PICK UP, SHAKASKRAAL TA: SAME ROUTE TO BALLITO BUSINESS PARK TAXI RANK.	XI RANK TO	DRIEFONTEIN (DROP OFF AND PICK UP) AND RETURN ALONG



# **GAZETTE**

LGKZNG43-2023-JAN

**REGION: ALL** 

1)	Application Number: APP0148820	2)	Gazette Number: LGKZNG43-2023-JAN
3)	Applicant: J GOVENDER ID NO. 8411235263085 Association: DOLPHIN COAST TAXI OWNERS ASSOCIATION	4)	Applicant Address: P O BOX 57 SHAKASKRAAL 4430
5)	Existing Licence Holder: NOT APPLICABLE ID NO. NOT APPLICABLE	6)	Existing Licence Holder Address: NOT APPLICABLE
7)	Type of application: NEW OPERATING LICENCE	8)	Operating Licence Number: NOTAVAILABLE
9)	Vehicle Type: MINIBUS	10)	1 X 15 (SEATED) + 0 (STANDING)
11)	Region: ILEMBE		
12.1	2100JU2206LS10047557 - SHAKASKRAAL - TONGAAT BALLITO VIA SHAKASKRAAL TO TONGAAT FROM BALLITO BUSINESS PARK TAXI RANK (PICK UP PASSENGERS) JOIN R102 SHAKASKRAAL (PICKING UP AND DROPPING OFF) UMHLALI,SHAKAHEAD,COMPENSATION AND FRASERS AND DROPPING OFF IN TOWN CENTRE AT TONGAAT TAXI RANK AND RETURN ALONG SAME ROUTE TO FRASERS,SHAKASHEAD,COMPENSATION, UMHLALI, SHAKASKRAAL AND FINALLY TO BALLITO BUSINESS PARK TAXI RANK.		
12.2	2206LS22027Q10047560 - BALLITO TO STANGER FROM BALLITO BUSINESS PARK TAXI RANK (PICK & DROP), ZIMBALI ENTRANCE, BALIITO DRIVE, COMPENSATION BEACH ROAD, DOLPHIN CRESCENT, OCEAN DRIVE, SHEFFIELD DRIVE, MR474, N2 TO SHAKA'S HEAD, R102, UMHLALI VILLAGE, R102 TO SHAKA KRAAL, NKOBONGO TOWNSHIP, GLENDALE, R102 TO ETETE TOWNSHIP, SHAVIN'S TRANING STORE, R102 TO STANGER TOWN CENTRE AND RETURN ALONG SAME ROUTE TO BALLITO BUSINESS PARK TAXI RANK.		
12.3	2206LS2206LS00047558 - BALLITO TO TONGAAT FROM BALLITO BUSINESS PARK, NORTH ALONG N2,MR474,SHEFFIELD DRI BALLITO DRIVE,M4 SOUTH, ZIMBALI(PICK AND DROP) AND FINALLY ALONG RETURN ALONG THE SAME ROUTE.		
12.4	2206LS2206LS00047561 - BALLITO TO DURBAN FROM BALLITO BUSINESS PARK TAXI RANK,PICK UP,ALONG M4 SOUTH,ZIN SAME ROUTE TO BALLITO BUSINESS PARK.	1BALI (PI	CK UP) TO DURBAN CITY CENTRE PICK UP AND RETURN ALONG
12.5	2206LS2206LS00047563 - BALLITO TO EMPANGENI FROM BALLITO BUSINESS PARK TAXI RANK, M4 NORTH,DIRECT TO TAWA F BALLITO BUSINESS PARK.	ROAD,R3	14, TO "A" TAXI RANK DROPPING OFF ONLY AND RETURN EMPTY TO
12.6	2206LS2206LS00047564 - BALLITO TO DRIEFONTEIN FROM BALLITO BUSINESS PARK TAXI RANK, PICK UP, SHAKASKRAAL TAXI F SAME ROUTE TO BALLITO BUSINESS PARK TAXI RANK.	RANK TO	D DRIEFONTEIN (DROP OFF AND PICK UP) AND RETURN ALONG



# **GAZETTE**

LGKZNG43-2023-JAN

**REGION: ALL** 

1)	Application Number: APP0148822	2)	Gazette Number: LGKZNG43-2023-JAN	
3)	Applicant: N LEPHALO ID NO. 7309305343087 Association: DOLPHIN COAST TAXI OWNERS ASSOCIATION	4)	Applicant Address: PO BOX 145 SHAKASKRAAL, 4430	
5)	Existing Licence Holder: NOT APPLICABLE ID NO. NOT APPLICABLE	6)	Existing Licence Holder Address: NOT APPLICABLE	
7)	Type of application: NEW OPERATING LICENCE	8)	Operating Licence Number: NOTAVAILABLE	
9)	Vehicle Type: MINIBUS	10)	1 X 15 (SEATED) + 0 (STANDING)	
11)	Region: ILEMBE			
12.1	2100JU2206LS10047557 - SHAKASKRAAL - TONGAAT BALLITO VIA SHAKASKRAAL TO TONGAAT FROM BALLITO BUSINESS PARK TAXI RANK (PICK UP PASSENGERS) JOIN R102 SHAKASKRAAL (PICKING UP AND DROPPING OFF) UMHLALI,SHAKAHEAD,COMPENSATION AND FRASERS AND DROPPING OFF IN TOWN CENTRE AT TONGAAT TAXI RANK AND RETURN ALONG SAME ROUTE TO FRASERS,SHAKASHEAD,COMPENSATION,UMHLALI, SHAKASKRAAL AND FINALLY TO BALLITO BUSINESS PARK TAXI RANK.			
12.2	2206LS22027Q10047560 - BALLITO TO STANGER FROM BALLITO BUSINESS PARK TAXI RANK (PICK & DROP), ZIMBALI ENTRANCE, BALIITO DRIVE, COMPENSATION BEACH ROAD, DOLPHIN CRESCENT, OCEAN DRIVE, SHEFFIELD DRIVE,MR474,N2 TO SHAKA'S HEAD,R102,UMHLALI VILLAGE,R102 TO SHAKA KRAAL, NKOBONGO TOWNSHIP,GLENDALE,R102 TO ETETE TOWNSHIP, SHAVIN'S TRANING STORE, R102 TO STANGER TOWN CENTRE AND RETURN ALONG SAME ROUTE TO BALLITO BUSINESS PARK TAXI RANK.			
12.3	2206LS2206LS00047558 - BALLITO TO TONGAAT FROM BALLITO BUSINESS PARK, NORTH ALONG N2,MR474,SHEFFIELD D BALLITO DRIVE,M4 SOUTH, ZIMBALI(PICK AND DROP) AND FINALLY ALOI RETURN ALONG THE SAME ROUTE.	DRIVE, OCE NG WATSO	AN DRIVE, DOLPHIN CRESCENT, COMPENSATION BEACH ROAD, N HIGHWAY TO TONGAAT TOWN CENTRE FOR DROP OFF AND	
12.4	2206LS2206LS00047561 - BALLITO TO DURBAN FROM BALLITO BUSINESS PARK TAXI RANK,PICK UP,ALONG M4 SOUTH, SAME ROUTE TO BALLITO BUSINESS PARK.	ZIMBALI (PI	CK UP) TO DURBAN CITY CENTRE PICK UP AND RETURN ALONG	
12.5	2206LS2206LS00047563 - BALLITO TO EMPANGENI FROM BALLITO BUSINESS PARK TAXI RANK, M4 NORTH,DIRECT TO TAW BALLITO BUSINESS PARK.	/A ROAD,R3	34, TO "A" TAXI RANK DROPPING OFF ONLY AND RETURN EMPTY TO	
12.6	2206LS2206LS00047564 - BALLITO TO DRIEFONTEIN FROM BALLITO BUSINESS PARK TAXI RANK, PICK UP, SHAKASKRAAL TA: SAME ROUTE TO BALLITO BUSINESS PARK TAXI RANK.	XI RANK TO	D DRIEFONTEIN (DROP OFF AND PICK UP) AND RETURN ALONG	



## **GAZETTE**

LGKZNG43-2023-JAN

		Province of KwaZulu-Natal		
1)	Application Nun	nber: APP0148824	2)	Gazette Number: LGKZNG43-2023-JAN
3)	Applicant: AJ TS ID NO. 61110658 Association: UN		4)	Applicant Address: P O BOX 4 UMZIMKHULU 3297
5)	Existing Licence ID NO. NOT APP	e Holder: NOT APPLICABLE PLICABLE	6)	Existing Licence Holder Address: NOT APPLICABLE
7)	Type of applicat	tion: NEW OPERATING LICENCE	8)	Operating Licence Number: NOTAVAILABLE
9)	Vehicle Type: M	INIBUS	10)	1 X 15 (SEATED) + 0 (STANDING)
11)	Region: HARRY	GWALA		
12.1	CLYDESDALE PI RIGHT TO RIET\ TURN LEFT AT N	ROCEED AND PASS IBISI TOWNSHIP PROCEED AND PASS F	RIETVLE PICK-UF ID TURN	IMKULU TAXI RANK TURN RIGHT JOIN R56 PROCEED AND PASS SECONDARY SENIOR SECONDARY SCHOOL PROCEED AND TURN S RETURN BACK AND TURN RIGHT JOIN R56 PROCEED ABND RIGHT JOIN MARCHISON STREET AND CROSS MASGRAVE ID RETURN ON THE SAME ROUTE.
12.2	3100LL21009Z10047056 - FROM UMZIMKULU TAXI RANK TURN RIGHT JOIN R576 PROCEED PASS CLYDSDALE J.S.S. PROCEED AND PASS IBISI/ SHIP PROCEED AND PASS RIETVLEI LOCATION PROCEED AND PASS NGQUMARHENI JUCTION PROCEED AND TURN RIGHT JOIN R56, PASS WIMPY PROCEED AND JOIN HOPE STREET TURN RIGHT JOIN DOWER STREET TO KOKSTAD TAXI RANK AND RETURN ON THE SAME ROUTE.			
12.3	3100LL2100D510047050 - UMZIMKULU TO MATATIELE FROM UMZIMKULU TAXI RANK TURN RIGHT JOIN R56 PASS CLYDESDALE PROCEED AND PASS IBISI TOWNSHIP, RIETVLEI LOCATION PROCEED AND TURN RIGHT JOIN R56 PASS WIMPY, PROCEED JOIN HOPE STREET PROCEED AND TURN LEFT JOIN R56 PASS CEDAVILLE PROCEED AND TURN RIGHT JOIN MARKET STREET TO MATATIELE TAXI RANK AND RETURN ON THE SAME ROUTE.			
12.4	3100LL22068T10	047952 - UMZIMKULU - PIETERMARITZBURG		
	JOIN ALEXANDE		EED TU	ASS RICHMOND PROCEED AND PASS THORNVILLE PROCEED AND RN RIGHT JOIN LANGALIBALELE STREET PROCEED TURN LEFT FURN ON THE SAME ROUTE.
12.5	UMZIMKHULU TA N3 PASS CAMPE ROAD PROCEEL	ERDOWN PASS MARIAN HILL TOLL PLAZA PROCEED AND TU	IRN LEF D TURN	OND PROCEED AND TURN RIGHT JOIN UMLAAS ROAD AND JOIN I TO M1 RICHMOND ROAD OFF RAMP TURN LEFT TO RICHMOND RIGHT TO CROMPTON ROAD TURN LEFT TO M13 PROCEED AND D AND TURN TO DURBAN THEATRE LANE TAXI RANK.
	JOIN N3 TAKE M	I13 OFF RAMP PROCEED ON M13 TURN LEFT TO M31 OLD M DIN N3 PROCEED TURN RIGHT TO BEREA ROAD JOIN WEST	AIN ROA	R56 PASS IXOPO,PASS RICHMOND TURN RIGHT TO UMLAAS ROAD ID (DROP OFF PROCEED AND TURN RIGHT TO CROMPTON TURN AND TURN LEFT TO BROOK ROAD AND TURN RIGHT TO DURBAN
		ISS CAMPER DOWN TURN LEFT TO UMLAAS ROAD TURN LE		TO RUSSELL STREET TURN LEFT TO PINE STREET JOIN N3 PASS 56 PASS RICHMOND PASS IXOPO PROCEED TURN RIGHT TO
12.6	3100LL3100LI100	047063 - UMZIMKULU - UMTATA		
	RIETVLEI LOCAT	TION AND HOSPITAL PROCEED AND TURN LEFT JOIN N2 PA	SS MT. A ASS NOI	N PROCEED AND PASS IBISI LOCATION PROCEED AND PASS YLIFF PASS MT. FRERE. THERE ARE DROP OFFS, PASS QUMBU. RTH CREST CROSS UMTATA BRIDGE PROCEED AND TURN RIGHT. ITE.
12.7	3100LL3100LL00	047956 - UMZIMKULU - RIETVLEI		
	PICK-UPS PASS KWAZULU AND : MATUGULU BRII & PICK-UPS) PF PICKUPS) PROC & PICK-UPS) PR	STRAL HOEK BRANCH (DROP-OFF & PICK-UPS) PROCEED T SLOVAS (DROP-OFFS & PICK-UPS) PROCESS TO DUZE & S.D. DGE,TO MLOZ-ANA (DROP-OFFS & PICK-UPS) PROCEED AND ROCEED & CROSS ELUCINGWENI BRIDGE TO KOKSHILL STC JEED TO KWANKOSI STOP (DROP-OFFS & PICK-UPS) PROCE	O ELUT DAMOYI CROSS PP (DROF SSS & PA ROCEEI	SDALE PASS MABHOLIDI BRANCH AND THERE ARE DROP-OFFS & HUMENI THERE ARE (DROP-OFFS & PICK UPS) PROCESS TO THERE ARE (DROP-OFFS & PICK-UPS) PROCEED AND CROSS IBISI LOCATION TO ESIMPINTSHWENI & ESIHLAHLENI (DROP-OFFS POFF & PICKUPS) PROCEED TO KWANKOSI STOP (DROP-OFF & SS GRAVE YARD TO PHOLAPAKI & MAHOBE BRANCH (DROP-OFFS OF AND CROSS DONKERHOEK BRIDGE & PASS BRIDGE PASS
12.8	HOPEWELL BRA			CEED AND PASS CARISBROOK STATION PROCEED AND PASS AND SCHOOL PROCEED AND PASS KFC AND TURN RIGHT TO IXOPO



LGKZNG43-2023-JAN

4)	Application Number: APP0148829	0)	Gazette Number: LGKZNG43-2023-JAN
1)	Application Number: AFF0140029	2)	Gazette Number: LGRZNG45-2025-JAN
3)	Applicant: M NENE	4)	Applicant Address:
	ID NO. 9811116004087 Association: DURBAN LINER TAXI ASSOCIATION		59 DIAKONIA AVENUE DURBAN
	ASSOCIATION		4000
-	Existing Licence Holder: SM NENE	6)	Existing Licence Holder Address:
5)	ID NO. 7705075583085	0)	Existing Licence Holder Address.
	12 1101 11 0001 0000000		59 ST ANDREWS
			DURBAN
			4001
7)	Type of application: NORMAL TRANSFER	8)	Operating Licence Number: LGKZN1303000180
9)	Vehicle Type: MINIBUS	10)	1 X 15 (SEATED) + 0 (STANDING)
11)	Region: DURBAN CENTRAL		
12.1	21004R21004R00047273 - DURBAN METRO TO REDHILL POST OFFICE		
	DURBAN TO REDHILL VIA ALICE STREET, RUSSEL STREET, UMGENI ROAD	,	
12.2	21004R21004R00047274 - DURBAN METRO TO REDHILL POST OFFICE DURBAN TO REDHILL VIA ALICE STREET, RUSSEL STREET, UMGENI ROAD		
100	, , , , , , , , , , , , , , , , , , , ,		ITO DUOCELL OTDEET BIOLITINITO ALIOE OTDEET, LEET INTO
12.3	21004R21004R00047999 - FROM THEATRE LANE, RANK NO.82 WEST STREET LEFT INTO RUSSELL STREET RIGHT INTO ALICE STREET, LEFT INTO ALBERT STREET INTO UMGENI ROAD. INTO NORTH COAST ROAD RIGHT INTO OLD NORTH COAST ROAD TO RED HILL POST OFFICE PICK UP AND		
	DROP OFF AND RETURN ALONG NORTH COAST ROAD, UMNGENI ROAD, SI		
	LEFT INTO LEOPOLD STREET, RIGHT TO WARWICK AVENUE, RIGHT INTO A		
	INTO BROOK STREET, RIGHT INTO THEATRE LANE AND PROCEED TO THE DOWN ONLY AT DESIGNATED TAXI RANKS OR TAXI STOPS, WHICH SHALL		
	NOT PERMITTED WITHOUT THE WRITTEN PERMISSION OF THE LANDLORD		
	ENTERED INTO AN AGREEMENT WITH OTHER OPERATORS ON A COMMON	ROUTE,	AS CONTEMPLATED BY SECTION 88 (2) (B) OF ACT 22 OF 2000,
	THE PICKING UP OR SETTING OF PASSENGERS ON SUCH ROUTE IS NOT F		
	BOARD. 4. AT RANKS, WHETHER ON -STREET OR ON-STREET, ONLY THE T OCCUPY THE RANK. EXCESS VEHICLES MUST HOLD ELSEWHERE AT DESI		



# **GAZETTE**

LGKZNG43-2023-JAN

**REGION: ALL** 

1)	Application Number: APP0148833	2)	Gazette Number: LGKZNG43-2023-JAN	
3)	Applicant: DD LYNN ID NO. 7812065283088 Association: DOLPHIN COAST TAXI OWNERS ASSOCIATION	4)	Applicant Address: PO BOX 864 UMHLALI 4390	
5)	Existing Licence Holder: NOT APPLICABLE ID NO. NOT APPLICABLE	6)	Existing Licence Holder Address: NOT APPLICABLE	
7)	Type of application: NEW OPERATING LICENCE	8)	Operating Licence Number: NOTAVAILABLE	
9)	Vehicle Type: MINIBUS	10)	1 X 15 (SEATED) + 0 (STANDING)	
11)	Region: ILEMBE			
12.1	2100JU2206LS10047557 - SHAKASKRAAL - TONGAAT BALLITO VIA SHAKASKRAAL TO TONGAAT FROM BALLITO BUSINESS PARK TAXI RANK (PICK UP PASSENGERS) JOIN R102 SHAKASKRAAL (PICKING UP AND DROPPING OFF) UMHLALI,SHAKAHEAD,COMPENSATION AND FRASERS AND DROPPING OFF IN TOWN CENTRE AT TONGAAT TAXI RANK AND RETURN ALONG SAME ROUTE TO FRASERS,SHAKASHEAD,COMPENSATION,UMHLALI, SHAKASKRAAL AND FINALLY TO BALLITO BUSINESS PARK TAXI RANK.			
12.2	2206LS22027Q10047560 - BALLITO TO STANGER FROM BALLITO BUSINESS PARK TAXI RANK (PICK & DROP), ZIMBALI ENTRANCE, BALIITO DRIVE, COMPENSATION BEACH ROAD, DOLPHIN CRESCENT, OCEAN DRIVE, SHEFFIELD DRIVE,MR474,N2 TO SHAKA'S HEAD,R102,UMHLALI VILLAGE,R102 TO SHAKA KRAAL, NKOBONGO TOWNSHIP,GLENDALE,R102 TO ETETE TOWNSHIP, SHAVIN'S TRANING STORE, R102 TO STANGER TOWN CENTRE AND RETURN ALONG SAME ROUTE TO BALLITO BUSINESS PARK TAXI RANK.			
12.3	2206LS2206LS00047558 - BALLITO TO TONGAAT FROM BALLITO BUSINESS PARK, NORTH ALONG N2,MR474,SHEFFIELD D BALLITO DRIVE,M4 SOUTH, ZIMBALI(PICK AND DROP) AND FINALLY ALON RETURN ALONG THE SAME ROUTE.	RIVE, OCE NG WATSO	AN DRIVE, DOLPHIN CRESCENT, COMPENSATION BEACH ROAD, N HIGHWAY TO TONGAAT TOWN CENTRE FOR DROP OFF AND	
12.4	2206LS2206LS00047561 - BALLITO TO DURBAN FROM BALLITO BUSINESS PARK TAXI RANK,PICK UP,ALONG M4 SOUTH,Z SAME ROUTE TO BALLITO BUSINESS PARK.	ZIMBALI (PI	CK UP) TO DURBAN CITY CENTRE PICK UP AND RETURN ALONG	
12.5	2206LS2206LS00047563 - BALLITO TO EMPANGENI FROM BALLITO BUSINESS PARK TAXI RANK, M4 NORTH,DIRECT TO TAWA BALLITO BUSINESS PARK.	A ROAD,R3	34, TO "A" TAXI RANK DROPPING OFF ONLY AND RETURN EMPTY TO	
12.6	2206LS2206LS00047564 - BALLITO TO DRIEFONTEIN FROM BALLITO BUSINESS PARK TAXI RANK, PICK UP, SHAKASKRAAL TAX SAME ROUTE TO BALLITO BUSINESS PARK TAXI RANK.	(I RANK TC	D DRIEFONTEIN (DROP OFF AND PICK UP) AND RETURN ALONG	



LGKZNG43-2023-JAN

**REGION: ALL** 

Application Number: APP0148834

Applicant: CB DHLOMO 3)

ID NO. 7706305920089 Association: KLIPRIVER TAXI ASSOCIATION

**Existing Licence Holder:** NOT APPLICABLE **ID NO.** NOT APPLICABLE 5)

Type of application: NEW OPERATING LICENCE 7)

Vehicle Type: MINIBUS 9)

Region: UTHUKELA 11)

2) Gazette Number: LGKZNG43-2023-JAN

4) **Applicant Address:** 

> ENTOKOZWENI EZAKHENI 3381

**Existing Licence Holder Address:** NOT APPLICABLE 6)

**Operating Licence Number: NOTAVAILABLE** 8)

1 X 15 (SEATED) + 0 (STANDING) 10)

12.1 2202DH2202DH00053442 - EZAKHENI TO LADYSMITH/LYELL STREET TAXI RANK ROUTE ONE

IZUZZINIZZUZINIZZUZINIOU033442 - EZAKHENI I O LADYSMI IHILYELL STREET I TAXI RANK ROUTE ONE
A INBOUND: FROM EZAKHENI TAXI RANK AT SHAKA STREET, ALONG SHAKA STREET TURN INTO P325 LOAD AND OFFLOAD, ALONG P325 TURN LEFT
INTO HELPMEKAAR ROAD LOAD AND OFFLOAD INTO DANSKRAAL LOAD AND OFFLOAD, ALONG HELPMEKAAR ROAD TURN LEFT INTO NEWCASTLE
ROAD, TURN LEFT INTO THOMPSON ROAD INTO ILLING ROAD LOAD AND OFFLOAD ALONG ILLING ROAD TURN RIGHT INTO ALFRED STREET TURN
LEFT INTO CRAWSHAW ROAD INTO LYEEL STREET, TURNRIGHT INTO LYELL STREET TAXI RANK.OR PROCEED ALONG ALFRED STREET, TURN LEFT
INTO MURCHISON STREET OFFLOAD ALONG MURCHISON TURN LEFT INTO KING STREET TURN LEFT INTO LYELL STREET AND TURN RIGHT INTO
LYELL STREET TAXI RANK.

B. OUTBOUND: FROM LYELL STREET TAXI RANK TURN LEFT INTO QUEEN STREET,TURN RIGHT INTO LYELL STREET ALONG LYEEL STREET INTO CRASHSHAW ROAD ALONG CRAWSHAW ROAD INTO NEWCASTLE ROAD ALONG NEWCASTLE ROAD TURN RIGHT INTO HELPMEKAAR ROAD ALONG HELPMEKAAR ROAD TURN RIGHT INTO P323 ROAD ALONG P325 ROAD TURN RIGHT INTO SHAKA STREET IN EZAKHENI TAXI RANK

ROUTE TWO A. INBOUND : FROM EZAKHENI D SECTION BUS TERMINUS STIMELA ROAD ALONG STIMELA ROAD TURN LEFT INTO P333 TURN LEFT INTO EZAKHENI INDUSTRIAL AREA(PIETERS)

B. OUTBOUND:USE THE SAME ROUTE AS PER FORWARD ROUTE.



LGKZNG43-2023-JAN

**REGION: ALL** 

Application Number: APP0148835

Applicant: MN SHEZI 3)

ID NO. 5804300584083 Association: KLIPRIVER TAXI ASSOCIATION

**Existing Licence Holder:** NOT APPLICABLE **ID NO.** NOT APPLICABLE 5)

Type of application: NEW OPERATING LICENCE 7)

Vehicle Type: MINIBUS 9)

Region: UTHUKELA 11)

2) Gazette Number: LGKZNG43-2023-JAN

4) **Applicant Address:** P.O. BOX 3493 EZAKHENI LADYSMITH KWA-ZULU NATAL

3370

**Existing Licence Holder Address:** NOT APPLICABLE 6)

Operating Licence Number: NOTAVAILABLE 8)

1 X 15 (SEATED) + 0 (STANDING) 10)

2202DH2202DH00052785 - ST.CHADS TO LADYSMITH/LYELL STREET TAXI RANK

INBOUND

INBOUND:
FROM ST CHADS BUS TERMINUS, ALONG ST. CHADS ROAD TURN LEFT INTO HELPMEKAAR ROAD TO DANSKRAAL LOAD AND OFFLOAD ALONG
HELPMEKAAR ROAD TURN LEFT INTO NEWCASTLE ROAD ALONG NEWCASTLE ROAD TURN LEFT INTO THOMPSON ROAD, ALONG THOMPSON ROAD
INTO ILLING ROAD LOAD AND OFFLOAD, ALONG ILLING ROAD TURN RIGHT INTO ALFRED STREET ALONG ALFRED STREET TURN LEFT INTO
CRAWSHAW ROAD INTO LYELL STREET ALONG LYELL STREET TURN LEFT INTO LYELL STREET TAXI RANK.

FROM LYELL STREET TAXI RANK, TURN LEFT INTO QUEEN STREET ALONG QUEEN STREET TURN RIGHT INTO LYELL STREET, ALONG LYELL STREET INTO CRAWSHAW ROAD INTO NEWCASTLE ROAD, ALONG NEWCASTLE ROAD TURN RIGHT INTO HELPMEKAAR ROAD ALONG HELPMEKAAR ROAD TURN RIGHT INTO ST. CHADS ROAD OFFLOAD AND LOAD INTO ST. CHADS BUS TERMINUS.



LGKZNG43-2023-JAN

**REGION: ALL** 

1) Application Number: APP0148836

Applicant: VUMOKWAKHE SIBISI 3)

ID NO. 5407305427082 Association: KLIPRIVER TAXI ASSOCIATION

Existing Licence Holder: NOT APPLICABLE 5)

**ID NO. NOT APPLICABLE** 

Type of application: NEW OPERATING LICENCE 7)

Vehicle Type: MINIBUS 9)

Region: UTHUKELA 11)

2) Gazette Number: LGKZNG43-2023-JAN

4) **Applicant Address:** PRIVATE BAG V9986 LADYSMITH 3370

Existing Licence Holder Address: NOT APPLICABLE 6)

8) Operating Licence Number: NOTAVAILABLE

1 X 15 (SEATED) + 0 (STANDING) 10)

12.1 2202DH2100BF00051106 - EZAKHENI TO LADYSMITH/EMNAMBITHI

FROM APPROVED TAXI RANK AT SECTION E SUPERMARKET, CHIEF LUTHULI STREET TURN RIGHT INTO MOSES MABIDA STREET, TURN LEFT INTO P333 ROAD, TURN RIGHT INTO PIETERS ROAD, TURN LEFT TO HELPMEKAAR ROAD, DANSKRAAL LOAD AND OFFLOAD, PROCEED TO HELPMEKAAR ROAD, TURN LEFT INTO NEWCASTLE ROAD AND TURN LEFT INTO THOMPSON ROAD, ILLING ROAD LOAD AND OFFLOAD, TURN RIGHT INTO ALFRED STREET, TURN LEFT INTO CRAWSHAW ROAD INTO LYELL STREET TURN LEFT INTO LYELL STREET, ALTERNATIVELY, PROCEED ALONG ALFRED STREET TURN LEFT INTO MURCHISON STREET OFFLOAD ALONG MURCHISON AND TURN LEFT INTO KING STEED AND LEFT INTO LYELL STREET AND THE PARK. TURN RIGHT INTO LYELL STREET TAXI RANK.

TURN LEFT INTO D287 ROAD ALONG D287 OFFLOAD AND LOAD, TURN LEFT INTO BEWCASTLE ROAD N11, TURN LEFT INTO DRIEFONTEIN ROAD, TURN LEFT INTO D287 ROAD ALONG D287 OFFLOAD AND LOAD, TURN LEFT OR RIGHT INTO ESIDAKENI BURFORD TAXI RANK.

NB: LOAD AND OFFLOAD AT APPROVED AREAS ONLY.

12.2 2202DH2100BF00051107 - EZAKHENI E SECTION TO PIETERS INDUSTRIAL AREA.

INBOUND.

FROM SECTION E SUPERMARKET, CHIEF LUTHULI STREET TURN LEFT INTO MOSES MABIDA STREET ALONG MOSES MABIDA STREET, ALONG MOSES MADIBA, TURN RIGHT INTO RHOLIHLANHLA ROAD, ALONG RHOLIHLANHLA INTO PIETERS INDUSTRIAL AREA.

OR

FROM SECTION E SUPERMARKET, CHIEF ALBERT LUTHULI STREET, TURN RIGHT INTO MOSES MADIBA STREET, ALONG MOSES MADIBA STREET, TURN LEFT INTO P333 ROAD, ALONG P333 ROAD, INTO PIETERS INDUSTRIAL AREA



LGKZNG43-2023-JAN

**REGION: ALL** 

Gazette Number: LGKZNG43-2023-JAN

Application Number: APP0148837

Applicant: M A ZWANE 3)

ID NO. 6810245656083 Association: KLIPRIVER TAXI ASSOCIATION

**Existing Licence Holder:** NOT APPLICABLE **ID NO.** NOT APPLICABLE 5)

Type of application: NEW OPERATING LICENCE 7)

Vehicle Type: MINIBUS 9)

Region: UTHUKELA 11)

**Existing Licence Holder Address:** NOT APPLICABLE

**Operating Licence Number: NOTAVAILABLE** 

1 X 15 (SEATED) + 0 (STANDING) 10)

**Applicant Address:** 

PRIVATE BAG X20021 EZAKHENI LADYSMITH 3370

2)

4)

6)

8)

12.1 2202DH2100BF00051127 - ROSBOOM TO LADYSMITH / LYLEE STREET TAXI RANK.

INBOUND.

A. FROM ROSBOOM TAXI RANK D367 INTO SKIETDRIEFT ROAD OR PROCEED ALONG ROSBOOM ROAD AND TURN LEFT INTO R103 OFFLOAD AND LOAD OR ALONG SKIETDRIFT OFFLOAD AND LOAD, TURN INTO KLIPOORT, TURN INTO R103 AND TURN RIGHT INTO N11 AND TURN INTO LYLEE STREET TAXI RANK.

INBOUND.

B. FROM INSIMBINI TAXI RANK IN ROSBOOM GOODHOPE D367 TURN LEFT INTO R103 OFFLOAD AND LOAD AND TURN RIGHT INTO N11 INTO LYELL STREET TAXI RANK.

OUTBOUND

C. FROM LYELL STREET TAXI RANK TURN LEFT INTO QUEEN STREET AND TURN LEFT INTO LYELL STREET INTO N11 AND TURN LEFT INTO R103 ROAD AND TURN RIGHT INTO SKIETDRIFT ROAD AND TURN INTO KIPOORT, OFFLOAD AND LOAD ALONG KLIPOORT AND TURN INTO D367 ROAD AND TURN RIGHT INTO ROSBOOM TAXI RANK. ALTERNATIVELY, FROM R103 ROAD TURN RIGHT INTO D367 OFFLOAD AND LOAD THEN PROCEED INTO INSIMBINI TAXI RANK, GOOD HOPE.



LGKZNG43-2023-JAN

**REGION: ALL** 

1) Application Number: APP0148838

Applicant: TC SHABALALA 3)

ID NO. 7610110678082

Association: KLIPRIVER TAXI ASSOCIATION

Existing Licence Holder: NOT APPLICABLE 5)

**ID NO.** NOT APPLICABLE

Type of application: NEW OPERATING LICENCE 7)

Vehicle Type: MINIBUS 9) Region: UTHUKELA

11)

2) Gazette Number: LGKZNG43-2023-JAN

4) **Applicant Address:** LADYSMITH

Existing Licence Holder Address: NOT APPLICABLE 6)

Operating Licence Number: NOTAVAILABLE 8)

1 X 15 (SEATED) + 0 (STANDING) 10)

12.1

2202DH2202DH00053442 - EZAKHENI TO LADYSMITH/LYELL STREET TAXI RANK ROUTE ONE A INBOUND: FROM EZAKHENI TAXI RANK AT SHAKA STREET,ALONG SHAKA STREET TURN INTO P325 LOAD AND OFFLOAD,ALONG P325 TURN LEFT INTO HELPMEKAAR ROAD LOAD AND OFFLOAD INTO DANSKRAAL LOAD AND OFFLOAD,ALONG HELPMEKAAR ROAD TURN LEFT INTO NEWCASTLE ROAD, TURN LEFT INTO THOMPSON ROAD INTO ILLING ROAD LOAD AND OFFLOAD ALONG ILLING ROAD TURN RIGHT INTO ALFRED STREET TURN LEFT INTO CRAWSHAW ROAD INTO LYEEL STREET, TURNRIGHT INTO LYELL STREET TAXI RANK. OR PROCEED ALONG ALFRED STREET, TURN LEFT INTO MURCHISON STREET OFFLOAD ALONG MURCHISON TURN LEFT INTO KING STREET TURN LEFT INTO LYELL STREET AND TURN RIGHT INTO LYELL STREET TAXI RANK.

B. OUTBOUND: FROM LYELL STREET TAXI RANK TURN LEFT INTO QUEEN STREET, TURN RIGHT INTO LYELL STREET ALONG LYEEL STREET INTO CRASHSHAW ROAD ALONG CRAWSHAW ROAD INTO NEWCASTLE ROAD ALONG NEWCASTLE ROAD TURN RIGHT INTO HELPMEKAAR ROAD ALONG HELPMEKAAR ROAD TURN RIGHT INTO P323 ROAD ALONG P325 ROAD TURN RIGHT INTO SHAKA STREET IN EZAKHENI TAXI RANK

A. INBOUND: FROM EZAKHENI D SECTION BUS TERMINUS STIMELA ROAD ALONG STIMELA ROAD TURN LEFT INTO P333 TURN LEFT INTO EZAKHENI INDUSTRIAL AREA(PIETERS).

B. OUTBOUND: USE THE SAME ROUTE AS PER FORWARD ROUTE.



LGKZNG43-2023-JAN

**REGION: ALL** 

Application Number: APP0148845

3) Applicant: BJ NDLOVU ID NO. 6202025587086

ID NO. 6202025587086 Association: KLIPRIVER TAXI ASSOCIATION

5) Existing Licence Holder: NOT APPLICABLE

ID NO. NOT APPLICABLE

7) Type of application: NEW OPERATING LICENCE

9) Vehicle Type: MINIBUS

11) Region: UTHUKELA

2) Gazette Number: LGKZNG43-2023-JAN

4) Applicant Address: P.O BOX 55 LADYSMITH

6) Existing Licence Holder Address: NOT APPLICABLE

8) Operating Licence Number: NOTAVAILABLE

10) 1 X 15 (SEATED) + 0 (STANDING)

12.1 2202DJ2100BF00051124 - HOBSLAND TO LADYSMITH / LYELL STREET TAXI RANK.

INBOUND.

FROM APPROVED TAXI RANK D 343 ROAD, ALONG D343 ROAD, LOAD AND OFF LOAD PASSENGERS, ALONG D343 ROAD, EMHLANGANYELWA, TURN OFF, LOAD AND OFF LOAD D343 ROAD NGOJE, TURN OFF, LOAD AND OFF LOAD ALONG D343 ROAD KWA-MANZINI TURN OFF, LOAD AND OFF LOAD ALONG D343 ROAD INTO HYDEPARK ROAD, OFF LOAD ONLY, ALONG HYDE PARK INTO DIAMOND ROAD, ALONG DIAMOND ROADS, OFF LOAD ONLY, ALONG DIAMOND ROAD, TURN LEFT INTO EGERTON ROAD ALONG, TURN RIGHT INTO MURCHISON STREET, TURN LEFT INTO ALEXANDER STREET, ALONG ALEXANDRA STREET TURN RIGHT INTO LYELL STREET AND TURN LEFT INTO APPROVED TAXI RANK IN OK.

OUTBOUND

FROM LYELL STREET TAXI RANK OPPOSITE OK TURN RIGHT INTO LYELL STREET, ALONG LYELL STREET, INTO CRAWSHAW ROAD, TURN LEFT INTO ALBERT STREET, TURN RIGHT INTO MURCHISON STREET, TURN LEFT INTO EGERTON ROAD, TURN RIGHT INTO DIAMOND ROAD, INTO HYDE PARK ROAD, INTO D343 ROAD, KWA-MANZINI TURN OFF, LOAD AND OFFLOAD ALONG D343 ROAD, TURN OFF NGOJE, LOAD AND OFFLOAD D343, TURN OFF EMHLANGANYELWA SCHOOL, LOAD AND OFF LOAD D343 ROAD INTO APPROVED TAXI RANK AT HOBSLAND.



LGKZNG43-2023-JAN

**REGION: ALL** 

1) Application Number: APP0148848

Applicant: MD MAZIBUKO 3)

ID NO. 5701145847081
Association: KLIPRIVER TAXI ASSOCIATION

Existing Licence Holder: NOT APPLICABLE 5)

**ID NO.** NOT APPLICABLE

Vehicle Type: MINIBUS 9)

Region: UTHUKELA 11)

8) **Operating Licence Number: NOTAVAILABLE** 

**Existing Licence Holder Address:** 

Gazette Number: LGKZNG43-2023-JAN

1 X 15 (SEATED) + 0 (STANDING) 10)

**Applicant Address:** O BOX 11091

NOT APPLICABLE

LADYSMITH

12.1 2202DH2100BF00051106 - EZAKHENI TO LADYSMITH/EMNAMBITHI

Type of application: NEW OPERATING LICENCE

7)

FROM APPROVED TAXI RANK AT SECTION E SUPERMARKET, CHIEF LUTHULI STREET TURN RIGHT INTO MOSES MABIDA STREET, TURN LEFT INTO P333 ROAD, TURN RIGHT INTO PIETERS ROAD, TURN LEFT TO HELPMEKAAR ROAD, DANSKRAAL LOAD AND OFFLOAD, PROCEED TO HELPMEKAAR ROAD, TURN LEFT INTO NEWCASTLE ROAD AND TURN LEFT INTO THOMPSON ROAD, ILLING ROAD LOAD AND OFFLOAD, TURN RIGHT INTO ALFRED STREET, TURN LEFT INTO CRAWSHAW ROAD INTO LYELL STREET TURN LEFT INTO LYELL STREET, ALTERNATIVELY, PROCEED ALONG ALFRED STREET TURN LEFT INTO MURCHISON STREET OFFLOAD ALONG MURCHISON AND TURN LEFT INTO KING STEED AND LEFT INTO LYELL STREET AND THE PARK. TURN RIGHT INTO LYELL STREET TAXI RANK.

2)

4)

6)

TURN LEFT INTO D287 ROAD ALONG D287 OFFLOAD AND LOAD, TURN LEFT INTO BEWCASTLE ROAD N11, TURN LEFT INTO DRIEFONTEIN ROAD, TURN LEFT INTO D287 ROAD ALONG D287 OFFLOAD AND LOAD, TURN LEFT OR RIGHT INTO ESIDAKENI BURFORD TAXI RANK.

NB: LOAD AND OFFLOAD AT APPROVED AREAS ONLY

#### 12.2

2202DH2202DH00053442 - EZAKHENI TO LADYSMITH/LYELL STREET TAXI RANK ROUTE ONE
A INBOUND: FROM EZAKHENI TAXI RANK AT SHAKA STREET, ALONG SHAKA STREET TURN INTO P325 LOAD AND OFFLOAD, ALONG P325 TURN LEFT
INTO HELPMEKAAR ROAD LOAD AND OFFLOAD INTO DANSKRAAL LOAD AND OFFLOAD, ALONG HELPMEKAAR ROAD TURN LEFT INTO NEWCASTLE
ROAD, TURN LEFT INTO THOMPSON ROAD INTO ILLING ROAD LOAD AND OFFLOAD ALONG ILLING ROAD TURN RIGHT INTO ALFRED STREET TURN
LEFT INTO CRAWSHAW ROAD INTO LYEEL STREET, TURNRIGHT INTO LYELL STREET TAXI RANK.OR PROCEED ALONG ALFRED STREET, TURN LEFT
INTO MURCHISON STREET OFFLOAD ALONG MURCHISON TURN LEFT INTO KING STREET TURN LEFT INTO LYELL STREET AND TURN RIGHT INTO LYELL STREET TAXI RANK

B. OUTBOUND: FROM LYELL STREET TAXI RANK TURN LEFT INTO QUEEN STREET,TURN RIGHT INTO LYELL STREET ALONG LYEEL STREET INTO CRASHSHAW ROAD ALONG CRAWSHAW ROAD INTO NEWCASTLE ROAD ALONG NEWCASTLE ROAD TURN RIGHT INTO HELPMEKAAR ROAD ALONG HELPMEKAAR ROAD TURN RIGHT INTO P323 ROAD ALONG P325 ROAD TURN RIGHT INTO SHAKA STREET IN EZAKHENI TAXI RANK

A. INBOUND: FROM EZAKHENI D SECTION BUS TERMINUS STIMELA ROAD ALONG STIMELA ROAD TURN LEFT INTO P333 TURN LEFT INTO EZAKHENI INDUSTRIAL AREA(PIETERS).

B. OUTBOUND:USE THE SAME ROUTE AS PER FORWARD ROUTE.



LGKZNG43-2023-JAN

**REGION: ALL** 

1) Application Number: APP0148850

Applicant: SG SIWELA 3)

ID NO. 7206106412089 Association: KLIPRIVER TAXI ASSOCIATION

Existing Licence Holder: NOT APPLICABLE 5)

**ID NO. NOT APPLICABLE** 

Type of application: NEW OPERATING LICENCE 7)

Vehicle Type: MINIBUS 9)

Region: UTHUKELA 11)

2) Gazette Number: LGKZNG43-2023-JAN

4) **Applicant Address:** O BOX 592 LADYSMITH 3320

Existing Licence Holder Address: NOT APPLICABLE 6)

Operating Licence Number: NOTAVAILABLE 8)

1 X 15 (SEATED) + 0 (STANDING) 10)

2202DH2202DH00053442 - EZAKHENI TO LADYSMITH/LYELL STREET TAXI RANK ROUTE ONE A INBOUND: FROM EZAKHENI TAXI RANK AT SHAKA STREET,ALONG SHAKA STREET TURN INTO P325 LOAD AND OFFLOAD,ALONG P325 TURN LEFT INTO HELPMEKAAR ROAD LOAD AND OFFLOAD INTO DANSKRAAL LOAD AND OFFLOAD,ALONG HELPMEKAAR ROAD TURN LEFT INTO NEWCASTLE 12.1

ROAD, TURN LEFT INTO THOMPSON ROAD INTO ILLING ROAD LOAD AND OFFLOAD ALONG ILLING ROAD TURN RIGHT INTO ALFRED STREET TURN LEFT INTO CRAWSHAW ROAD INTO LYEEL STREET, TURNRIGHT INTO LYELL STREET TAXI RANK. OR PROCEED ALONG ALFRED STREET, TURN LEFT INTO MURCHISON STREET OFFLOAD ALONG MURCHISON TURN LEFT INTO KING STREET TURN LEFT INTO LYELL STREET AND TURN RIGHT INTO LYELL STREET TAXI RANK. B. OUTBOUND: FROM LYELL STREET TAXI RANK TURN LEFT INTO QUEEN STREET, TURN RIGHT INTO LYELL STREET ALONG LYEEL STREET INTO

CRASHSHAW ROAD ALONG CRAWSHAW ROAD INTO NEWCASTLE ROAD ALONG NEWCASTLE ROAD TURN RIGHT INTO HELPMEKAAR ROAD ALONG HELPMEKAAR ROAD TURN RIGHT INTO P323 ROAD ALONG P325 ROAD TURN RIGHT INTO SHAKA STREET IN EZAKHENI TAXI RANK A. INBOUND: FROM EZAKHENI D SECTION BUS TERMINUS STIMELA ROAD ALONG STIMELA ROAD TURN LEFT INTO P333 TURN LEFT INTO EZAKHENI INDUSTRIAL AREA(PIETERS).

B. OUTBOUND: USE THE SAME ROUTE AS PER FORWARD ROUTE.



LGKZNG43-2023-JAN

**REGION: ALL** 

1) Application Number: APP0148851

Applicant: MJ GAMEDE 3)

ID NO. 8303036785087 Association: KLIPRIVER TAXI ASSOCIATION

Existing Licence Holder: NOT APPLICABLE 5)

**ID NO. NOT APPLICABLE** 

Type of application: NEW OPERATING LICENCE 7)

Vehicle Type: MINIBUS 9)

Region: UTHUKELA 11)

2) Gazette Number: LGKZNG43-2023-JAN

4) **Applicant Address:** O BOX 2372 LADYSMITH 3370

**Existing Licence Holder Address:** NOT APPLICABLE 6)

8) Operating Licence Number: NOTAVAILABLE

1 X 15 (SEATED) + 0 (STANDING) 10)

12.1 2202DH2100BF00051106 - EZAKHENI TO LADYSMITH/EMNAMBITHI

FROM APPROVED TAXI RANK AT SECTION E SUPERMARKET, CHIEF LUTHULI STREET TURN RIGHT INTO MOSES MABIDA STREET, TURN LEFT INTO P333 ROAD, TURN RIGHT INTO PIETERS ROAD, TURN LEFT TO HELPMEKAAR ROAD, DANSKRAAL LOAD AND OFFLOAD, PROCEED TO HELPMEKAAR ROAD, TURN LEFT INTO NEWCASTLE ROAD AND TURN LEFT INTO THOMPSON ROAD, ILLING ROAD LOAD AND OFFLOAD, TURN RIGHT INTO ALFRED STREET, TURN LEFT INTO CRAWSHAW ROAD INTO LYELL STREET TURN LEFT INTO LYELL STREET, ALTERNATIVELY, PROCEED ALONG ALFRED STREET TURN LEFT INTO MURCHISON STREET OFFLOAD ALONG MURCHISON AND TURN LEFT INTO KING STEED AND LEFT INTO LYELL STREET AND THE PARK. TURN RIGHT INTO LYELL STREET TAXI RANK.

TURN LEFT INTO D287 ROAD ALONG D287 OFFLOAD AND LOAD, TURN LEFT INTO BEWCASTLE ROAD N11, TURN LEFT INTO DRIEFONTEIN ROAD, TURN LEFT INTO D287 ROAD ALONG D287 OFFLOAD AND LOAD, TURN LEFT OR RIGHT INTO ESIDAKENI BURFORD TAXI RANK.

NB: LOAD AND OFFLOAD AT APPROVED AREAS ONLY.

12.2 2202DH2100BF00051107 - EZAKHENI E SECTION TO PIETERS INDUSTRIAL AREA.

INBOUND.

FROM SECTION E SUPERMARKET, CHIEF LUTHULI STREET TURN LEFT INTO MOSES MABIDA STREET ALONG MOSES MABIDA STREET, ALONG MOSES MADIBA, TURN RIGHT INTO RHOLIHLANHLA ROAD, ALONG RHOLIHLANHLA INTO PIETERS INDUSTRIAL AREA.

OR

FROM SECTION E SUPERMARKET, CHIEF ALBERT LUTHULI STREET, TURN RIGHT INTO MOSES MADIBA STREET, ALONG MOSES MADIBA STREET, TURN LEFT INTO P333 ROAD, ALONG P333 ROAD, INTO PIETERS INDUSTRIAL AREA



LGKZNG43-2023-JAN

**REGION: ALL** 

) Application Number: APP0148852

3) Applicant: P MAGASELA ID NO. 5910265608088

ID NO. 5910265608088 Association: KLIPRIVER TAXI ASSOCIATION

5) Existing Licence Holder: NOT APPLICABLE

**ID NO.** NOT APPLICABLE

7) Type of application: NEW OPERATING LICENCE

9) Vehicle Type: MINIBUS

11) Region: UTHUKELA

2) Gazette Number: LGKZNG43-2023-JAN

4) Applicant Address: P.O BOX 1492 LADYSMITH

6) Existing Licence Holder Address: NOT APPLICABLE

............

8) Operating Licence Number: NOTAVAILABLE

10) 1 X 15 (SEATED) + 0 (STANDING)

12.1 2202DH2202DH00052785 - ST.CHADS TO LADYSMITH/LYELL STREET TAXI RANK

INBOUND

FROM ST CHADS BUS TERMINUS, ALONG ST. CHADS ROAD TURN LEFT INTO HELPMEKAAR ROAD TO DANSKRAAL LOAD AND OFFLOAD ALONG HELPMEKAAR ROAD TURN LEFT INTO NEWCASTLE ROAD ALONG NEWCASTLE ROAD TURN LEFT INTO THOMPSON ROAD, ALONG THOMPSON ROAD INTO ILLING ROAD LOAD AND OFFLOAD, ALONG ILLING ROAD TURN RIGHT INTO ALFRED STREET ALONG ALFRED STREET TURN LEFT INTO CRAWSHAW ROAD INTO LYELL STREET ALONG LYELL STREET TURN LEFT INTO LYELL STREET TAXI RANK.

OUTBOUND:

FROM LYELL STREET TAXI RANK, TURN LEFT INTO QUEEN STREET ALONG QUEEN STREET TURN RIGHT INTO LYELL STREET, ALONG LYELL STREET INTO CRAWSHAW ROAD INTO NEWCASTLE ROAD, ALONG NEWCASTLE ROAD TURN RIGHT INTO HELPMEKAAR ROAD ALONG HELPMEKAAR ROAD TURN RIGHT INTO ST.CHADS ROAD OFFLOAD AND LOAD INTO ST.CHADS BUS TERMINUS.



LGKZNG43-2023-JAN

**REGION: ALL** 

1) Application Number: APP0148853

Applicant: MA GAMEDE 3)

ID NO. 6302026503080 Association: KLIPRIVER TAXI ASSOCIATION

Existing Licence Holder: NOT APPLICABLE 5)

**ID NO. NOT APPLICABLE** 

Type of application: NEW OPERATING LICENCE 7)

Vehicle Type: MINIBUS 9)

Region: UTHUKELA 11)

2) Gazette Number: LGKZNG43-2023-JAN

4) **Applicant Address:** O BOX 2372 LADYSMITH 3370

**Existing Licence Holder Address:** NOT APPLICABLE 6)

8) Operating Licence Number: NOTAVAILABLE

1 X 15 (SEATED) + 0 (STANDING) 10)

12.1 2202DH2100BF00051106 - EZAKHENI TO LADYSMITH/EMNAMBITHI

FROM APPROVED TAXI RANK AT SECTION E SUPERMARKET, CHIEF LUTHULI STREET TURN RIGHT INTO MOSES MABIDA STREET, TURN LEFT INTO P333 ROAD, TURN RIGHT INTO PIETERS ROAD, TURN LEFT TO HELPMEKAAR ROAD, DANSKRAAL LOAD AND OFFLOAD, PROCEED TO HELPMEKAAR ROAD, TURN LEFT INTO NEWCASTLE ROAD AND TURN LEFT INTO THOMPSON ROAD, ILLING ROAD LOAD AND OFFLOAD, TURN RIGHT INTO ALFRED STREET, TURN LEFT INTO CRAWSHAW ROAD INTO LYELL STREET TURN LEFT INTO LYELL STREET, ALTERNATIVELY, PROCEED ALONG ALFRED STREET TURN LEFT INTO MURCHISON STREET OFFLOAD ALONG MURCHISON AND TURN LEFT INTO KING STEED AND LEFT INTO LYELL STREET AND THE PARK. TURN RIGHT INTO LYELL STREET TAXI RANK.

TURN LEFT INTO D287 ROAD ALONG D287 OFFLOAD AND LOAD, TURN LEFT INTO BEWCASTLE ROAD N11, TURN LEFT INTO DRIEFONTEIN ROAD, TURN LEFT INTO D287 ROAD ALONG D287 OFFLOAD AND LOAD, TURN LEFT OR RIGHT INTO ESIDAKENI BURFORD TAXI RANK.

NB: LOAD AND OFFLOAD AT APPROVED AREAS ONLY.

12.2 2202DH2100BF00051107 - EZAKHENI E SECTION TO PIETERS INDUSTRIAL AREA.

INBOUND.

FROM SECTION E SUPERMARKET, CHIEF LUTHULI STREET TURN LEFT INTO MOSES MABIDA STREET ALONG MOSES MABIDA STREET, ALONG MOSES MADIBA, TURN RIGHT INTO RHOLIHLANHLA ROAD, ALONG RHOLIHLANHLA INTO PIETERS INDUSTRIAL AREA.

OR

FROM SECTION E SUPERMARKET, CHIEF ALBERT LUTHULI STREET, TURN RIGHT INTO MOSES MADIBA STREET, ALONG MOSES MADIBA STREET, TURN LEFT INTO P333 ROAD, ALONG P333 ROAD, INTO PIETERS INDUSTRIAL AREA



LGKZNG43-2023-JAN

**REGION: ALL** 

1) Application Number: APP0148856

3) Applicant: P MAGASELA ID NO. 5910265608088

ID NO. 5910265608088

Association: KLIPRIVER TAXI ASSOCIATION

5) Existing Licence Holder: NOT APPLICABLE

**ID NO.** NOT APPLICABLE

7) Type of application: NEW OPERATING LICENCE

9) Vehicle Type: MINIBUS

11) Region: UTHUKELA

2) Gazette Number: LGKZNG43-2023-JAN

4) Applicant Address: P.O BOX 1492 LADYSMITH 3370

6) Existing Licence Holder Address: NOT APPLICABLE

...........

8) Operating Licence Number: NOTAVAILABLE

10) 1 X 15 (SEATED) + 0 (STANDING)

12.1 2202DH2100BF00051106 - EZAKHENI TO LADYSMITH/EMNAMBITHI

INBOLIND

INSUVID.
FROM APPROVED TAXI RANK AT SECTION E SUPERMARKET, CHIEF LUTHULI STREET TURN RIGHT INTO MOSES MABIDA STREET, TURN LEFT INTO P333 ROAD, TURN RIGHT INTO PIETERS ROAD, TURN LEFT TO HELPMEKAAR ROAD, DANSKRAAL LOAD AND OFFLOAD, PROCEED TO HELPMEKAAR ROAD, TURN LEFT INTO NEWCASTLE ROAD AND TURN LEFT INTO HOMOSON ROAD, ILLING ROAD LOAD AND OFF LOAD, TURN RIGHT INTO ALFRED STREET, TURN LEFT INTO CRAWSHAW ROAD INTO LYELL STREET TURN LEFT INTO LYELL STREET, ALTERNATIVELY, PROCEED ALONG ALFRED STREET TURN LEFT INTO MURCHISON STREET OFF LOAD ALONG MURCHISON AND TURN LEFT INTO KING STEED AND LEFT INTO LYELL STREET AND TURN RIGHT INTO LYELL STREET TAXI RANK.

OUTBOUND

TURN LEFT INTO D287 ROAD ALONG D287 OFFLOAD AND LOAD, TURN LEFT INTO BEWCASTLE ROAD N11, TURN LEFT INTO DRIEFONTEIN ROAD, TURN LEFT INTO D287 ROAD ALONG D287 OFFLOAD AND LOAD, TURN LEFT OR RIGHT INTO ESIDAKENI BURFORD TAXI RANK.

NB: LOAD AND OFFLOAD AT APPROVED AREAS ONLY.

12.2 2202DH2100BF00051107 - EZAKHENI E SECTION TO PIETERS INDUSTRIAL AREA.

INBOUND

FROM SECTION E SUPERMARKET, CHIEF LUTHULI STREET TURN LEFT INTO MOSES MABIDA STREET ALONG MOSES MABIDA STREET, ALONG MOSES MADIBA, TURN RIGHT INTO RHOLIHLANHLA ROAD, ALONG RHOLIHLANHLA INTO PIETERS INDUSTRIAL AREA.

OR

FROM SECTION E SUPERMARKET, CHIEF ALBERT LUTHULI STREET, TURN RIGHT INTO MOSES MADIBA STREET, ALONG MOSES MADIBA STREET, TURN LEFT INTO P333 ROAD, ALONG P333 ROAD, INTO PIETERS INDUSTRIAL AREA.



LGKZNG43-2023-JAN

**REGION: ALL** 

Application Number: APP0148859

Applicant: AZ MLOTSHWA 3)

ID NO. 5607310662082 Association: KLIPRIVER TAXI ASSOCIATION

Existing Licence Holder: NOT APPLICABLE 5)

**ID NO.** NOT APPLICABLE

Type of application: NEW OPERATING LICENCE 7)

Vehicle Type: MINIBUS 9)

Region: UTHUKELA 11)

2) Gazette Number: LGKZNG43-2023-JAN

4) **Applicant Address:** O BOX 2419 LADYSMITH

Existing Licence Holder Address: NOT APPLICABLE 6)

Operating Licence Number: NOTAVAILABLE 8)

1 X 15 (SEATED) + 0 (STANDING) 10)

12.1

2202F12202DH00051074 - PEACE TOWN TO LADYSMITH INBOUND: FROM KIRKINTULOCK TAXI RANK, ALONG KIRKINTULOCK ROAD, LOAD AND OFF LOAD PASSENGERS, TURN RIGHT INTO WATERSMEET ROAD, VIA PEACETOWN, LOAD AND OFF LOAD PASSENGERS, WATERSMEET ROAD, TURN LEFT INTO R103, HARRISMITH ROAD, ALONG R103 ROAD, TURN LEFT INTO PORT ROAD, ALONG PORT ROAD, TURN LEFT INTO PORT ROAD, ALONG PORT ROAD, TURN LEFT INTO CHEET, TURN LEFT INTO LYELL STREET, TURN LEFT INTO LYELL STREET TAXI RANK OR FROM PORT ROAD INTO KING STREET, TURN LEFT INTO LYELL STREET, PROCEED AND TURN RIGHT INTO LYELL STREET TAXI RANK.

OUTBOUND: FROM LYELL TAXI RANK, TURN LEFT INTO QUEEN STREET, TURN LEFT INTO LYELL STREET, ALONG LYELL STREET, TURN RIGHT INTO KING STREET, ALONG KING STREET, INTO PORT ROAD OR FROM LYELL STREET TAXI RANK, TURN LEFT QUEEN STREET, TURN LEFT INTO KEATE STREET, TURN RIGHT INTO PORT ROAD, TURN RIGHT INTO PORT ROAD, TURN RIGHT INTO WATERSMEET ROAD INTO PEACETOWN, OFF LOAD AND LOAD PASSENGERS, PROCEED ALONG WATERSMEET ROAD, TURN LEFT INTO KIRKINTULOCK ROAD, ALONG KIRKINTULOCK INTO KIRKINTULOCK TAXI RANK.



LGKZNG43-2023-JAN

**REGION: ALL** 

1) Application Number: APP0148860

3) Applicant: LN NSIBANYONI ID NO. 4511225434085

ID NO. 4511225434085 Association: KLIPRIVER TAXI ASSOCIATION

5) Existing Licence Holder: NOT APPLICABLE

**ID NO.** NOT APPLICABLE

LYELL STREET TAXI RANK.

7) Type of application: NEW OPERATING LICENCE

9) Vehicle Type: MINIBUS

11) Region: UTHUKELA

2) Gazette Number: LGKZNG43-2023-JAN

4) Applicant Address: P.O BOX 1170 EZAKHENI

6) Existing Licence Holder Address: NOT APPLICABLE

...........

8) Operating Licence Number: NOTAVAILABLE

10) 1 X 15 (SEATED) + 0 (STANDING)

12.1

2202DH2202DH00053442 - EZAKHENI TO LADYSMITH/LYELL STREET TAXI RANK ROUTE ONE
A INBOUND: FROM EZAKHENI TAXI RANK AT SHAKA STREET, ALONG SHAKA STREET TURN INTO P325 LOAD AND OFFLOAD, ALONG P325 TURN LEFT
INTO HELPMEKAAR ROAD LOAD AND OFFLOAD INTO DANSKRAAL LOAD AND OFFLOAD, ALONG HELPMEKAAR ROAD TURN LEFT INTO NEWCASTLE
ROAD, TURN LEFT INTO THOMPSON ROAD INTO ILLING ROAD LOAD AND OFFLOAD ALONG ILLING ROAD TURN RIGHT INTO ALFRED STREET TURN
LEFT INTO CRAWSHAW ROAD INTO LYELL STREET, TURNRIGHT INTO LYELL STREET TAXI RANK. OR PROCEED ALONG ALFRED STREET, TURN LEFT
INTO MURCHISON STREET OFFLOAD ALONG MURCHISON TURN LEFT INTO KING STREET TURN LEFT INTO LYELL STREET AND TURN RIGHT INTO

B. OUTBOUND: FROM LYELL STREET TAXI RANK TURN LEFT INTO QUEEN STREET,TURN RIGHT INTO LYELL STREET ALONG LYEEL STREET INTO CRASHSHAW ROAD ALONG CRAWSHAW ROAD INTO NEWCASTLE ROAD ALONG NEWCASTLE ROAD TURN RIGHT INTO HELPMEKAAR ROAD ALONG HELPMEKAAR ROAD TURN RIGHT INTO P323 ROAD ALONG P325 ROAD TURN RIGHT INTO SHAKA STREET IN EZAKHENI TAXI RANK

ROUTE TWO

A. INBOUND: FROM EZAKHENI D SECTION BUS TERMINUS STIMELA ROAD ALONG STIMELA ROAD TURN LEFT INTO P333 TURN LEFT INTO EZAKHENI INDUSTRIAL AREA(PIETERS).

B. OUTBOUND: USE THE SAME ROUTE AS PER FORWARD ROUTE.



LGKZNG43-2023-JAN

**REGION: ALL** 

Application Number: APP0148847

Applicant: SJ SITHOLE 3) ID NO. 8704076008084 Association: NOT AVAILABLE

Existing Licence Holder: NOT APPLICABLE 5)

**ID NO. NOT APPLICABLE** 

Type of application: NEW OPERATING LICENCE 7)

Vehicle Type: MINIBUS 9) Region: UTHUKELA 11)

2)

4)

**Existing Licence Holder Address:** NOT APPLICABLE 6)

**Applicant Address:** 

1203 AREA ROOI STEADVILLE

Operating Licence Number: NOTAVAILABLE 8)

Gazette Number: LGKZNG43-2023-JAN

1 X 13 (SEATED) + 0 (STANDING) 10)

12.1

KZPRERC2896794 - SCHOLARS AND THEIR PERSONAL EFFECTS:
1203 AREA E ROOI STEADVILLE LADYSMITH TO HAAS DAS SAVF PRE-PRIMARY SCHOOL.
FROM HOME AT 1203 AREA E ROOI STEADVILLE LADYSMITH AT 06:15 TURN LEFT TO HOUSE NO.12721, NO.12724, NO.12726 AND NO.12668 AND PICK UP FIVE CHILDREN THEN JOIN KING SHAK ROAD AND PICK UP ONE CHILD AT HOUSE NO.12673 AND HOUSE NO.12677 THEN TURN RIGHT TO KING SHAKA ROAD AND PICK UP ONE CHILD AT HOUSE NO.12673 AND HOUSE NO.12670 AND RIGHT TO KING SHAKA ROAD DRIVE STRAIGHT UNTIL I JOIN KING SABATHA ROAD ON THE LEFT TO JACOB ZUMA DRIVE PICK UP ONE CHILD AT HOUSE NO.169 THEN DRIVE STRAIGHT UNTIL I JOIN MADIBA DRIVE PICK UP ONE CHILD AT HOUSE NO.169 THEN DRIVE STRAIGHT UNTIL I JOIN MADIBA DRIVE PICK UP ONE CHILD AT HOUSE NO.3355 AND TWO CHILDREN AT HOUSE NO.13359 CONTINUE STRAIGHT ON OLIVER TAMBO UNTIL I REACH AREA J AND PICK UP ONE CHILD AT HOUSE NO.3355 AND TWO CHILDREN AT HOUSE NO.13359 CONTINUE STRAIGHT WITH OLIVER TAMBO AVENUE GO STRAIGHT UNTIL I JOIN HELPMEKAAR ROAD DRIVE STRAIGHT THEN TURN RIGHT TO DECOND AVENUE THEN REACH LIMIT COMBINED SCHOOL AND DROP OFF TEN CHILDREN THEN TURN BACK TO FIRST AVENUE AND TURN RIGHT TO DECOND AVENUE THEN REACH LIMIT COMBINED SCHOOL AND DROP OFF TEN CHILDREN THEN TURN BACK TO FIRST AVENUE AND TURN RIGHT TO JOIN HELPMAKAAR ROAD AND THEN AFTER THE ROBOT JOIN SHEPTON STREET GO STRAIGHT UNTIL I HYDE ROAD GO STRAIGHT UNTIL I REACH THEN TURN RIGHT TO FAIRCLOUGH ROAD THEN AT THE STOP SIGN TEN RIGHT TO COCCHRANNE ROAD AND KEEP LEFT TO FRANCIS ROAD AND TURN LEFT TO HAAS DAS SAVF PRE-PRIMARY SCHOOL AND DROP OFF THREE CHILDREN AT 07:25AM AND AT 14:PM TAKE THE SAME ROUTE IN REVERSE. OFF THREE CHILDREN AT 07:25AM AND AT 14:PM TAKE THE SAME ROUTE IN REVERSE



LGKZNG43-2023-JAN

**REGION: ALL** 

**Application Number:** APP0148844

Applicant: SJ SITHOLE 3) ID NO. 8704076008084 Association: NOT AVAILABLE

Existing Licence Holder: NOT APPLICABLE 5)

**ID NO.** NOT APPLICABLE

Type of application: NEW OPERATING LICENCE 7)

Vehicle Type: MINIBUS 9)

Region: UTHUKELA 11) 12.1

2) Gazette Number: LGKZNG43-2023-JAN

4) **Applicant Address:** 1203 AREA ROOI STEADVILLE

**Existing Licence Holder Address:** NOT APPLICABLE 6)

Operating Licence Number: NOTAVAILABLE 8)

1 X 15 (SEATED) + 0 (STANDING) 10)

KZPRERC2896843 - SCHOLARS AND THEIR PERSONAL EFFECTS:

1203 AREA E ROOI STEADVILLE LADYSMITH TO MKHAMBA PRIMARY SCHOOL
FROM HOME 1203 AREA E ROOI STEADVILLE AT 06:15AM TURN LEFT TO MADIBA DRIVE AND JOIN MADIBA DRIVE ON THE RIGHT UNTIL I TAKE RIGHT
TO CHRIS HANI DRIVE AND TAKE RIIGHT TO KING MOSHOESHOE ROAD AND PICK UP ONE CHILD AT HOUSE NO.621 THEN TURN LEFT TO CYRIL
RAMAPHOSA STREET AND TURN RIGHT TO PETER MOKABA ROAD AND PICK UP TWO CHILDREN AT HOUSE NO.715 THEN GO STRAIGHT THEN TURN
RIGHT TO JL DUBE DRIVE AND TAKE RIGHT TO KING MOSHOESHOE ROAD AND LEFT TO CHRIS HANI DRIVE TO JOIN MADIBA DRIVE STRAIGHT AND
TAKE RIGHT TO OLIVER TAMBO AVENUE AND TURN LEFT TO MAHATMA GANDH ISTREET AND PICK UP ONE CHILD AT HOUSE NO.1370 AND GO BACK
TO JOIN OLIVER TAMBA AVENUE TO THE LEFT CONTINUE STRAIGHT UNTIL MOSES MABHIDA DRIVE AND PICK UP ONE CHILD AT HOUSE NO.1102 AND
ONE CHILD AT HOUSE NO.1192 KEEP LEFT AND GO STRAIGHT WITH OLIVER TAMBO AVENUE THEN TURN RIGHT ON HARRY GWALA AVENUE THENU
ON THE LEFT TURN TO TERROR LEKOTA ROAD THEN TURN LEFT TO ANTON LEMBEDE ROAD AND PICK UP TWO CHILDREN AT HOUSE NO.2768 AND
STRAIGHT BACK TO OLIVER TAMBO AVENUE AND PICK UP ONE CHILD AT HOUSE NO.13021, ONE CHILD AT HOUSE NO.13243, ONE CHILD AT HOUSE NO.13021, ONE CHILD AT HOUSE NO.13243, ONE CHILD AT HOUSE NO.13021 AND THOUSE NO.13465 THEN GO STRAIGHT AND TURN
LEFT TO HELPMEKAAR ROAD AND CONTINUE STRAIGHT THEN TURN LEFT TO FIRST AVENUE AND TURN RIGHT TO SECOND AVENUE TO DROP OFF
12 CHILDREN AT LIMIT HILL COMBINE SCHOOL THEN THEN DRIVE BACK TO FIRST AVENUE AND TURN RIGHT TO HELPMEKAAR ROAD TO CROSS THE
ROBOT AND JOIN SHEPTON STREET UNTIL I REACH MKHAMBA PRIMARY SCHOOL AND DROP OFF 3 CHILDREN AT 07:20AM THEN AT 14:00 TAKE THE
ROBOT AND JOIN SHEPTON STREET UNTIL I REACH MKHAMBA PRIMARY SCHOOL AND DROP OFF 3 CHILDREN AT 07:20AM THEN AT 14:00 TAKE THE
ROBOT AND JOIN SHEPTON STREET UNTIL I REACH MKHAMBA PRIMARY SCHOOL AND DROP OFF 3 CHILDREN AT 07:20AM THEN AT 14:00 TAKE THE

SAME ROUTE IN REVERSE.



LGKZNG43-2023-JAN

**REGION: ALL** 

Application Number: APP0148864

3) Applicant: EM MBILI ID NO. 7101026318088

Association: GAMALAKHE TAXI OWNERS ASSOCIATION

**Existing Licence Holder:** NOT APPLICABLE **ID NO.** NOT APPLICABLE 5)

Type of application: NEW OPERATING LICENCE 7)

Vehicle Type: MINIBUS 9)

Region: UGU-OGWINI 11)

Gazette Number: LGKZNG43-2023-JAN 2)

4) Applicant Address: PORT SHEPSTONE

**Existing Licence Holder Address:** 6)

NOT APPLICABLE

**Operating Licence Number: NOTAVAILABLE** 8)

1 X 15 (SEATED) + 0 (STANDING) 10)

12.1 KZPRERC272493/1 - 1.4 GAMALAKHE TO MARGATE

ALTERNATE ROUTE 2

FORWARD JOURNEY

FROM APPROVED TAXI RANK IN GAMALAKHE, FOLLOW ROUTE AS PER 1.4 ABOVE UP TO R620 AT ST MICHAEL'S — ON — SEA, TURN RIGHT INTO AND ALONG D202, TURN LEFT INTO AND ALONG HILLSIDE CRESC., NOLANGENI RD 5 — 84, FAIRWAY 1 — 17 TO VENICE DR / BERON DR / GRINDEWALD DR 5 / VIENNA DR, BOND AVE / TURN RIGHT INTO AND ALONG MARINE DR, TURN RIGHT INTO AND ALONG OSTEN DR 28, 32 — PICK UP AND DROP OFF AT UVONGO — TURN RIGHT INTO AND ALONG WADEBRIDGE RD, TURN LEFT INTO AND ALONG PIONEER RD /UVONGO DR / D687 — PICK UP AND DROP OFF AR ROUTE RETURN TO UVONGO DR TURN RIGHT INTO AND ALONG R620 PICK UP AND DROP OFF ALONG R620 — TURN RIGHT INTO AND ALONG BAUHANIA AVE 45, TURN RIGHT ONTO FIR AVE 10, TURN LEFT INTO AND ALONG BAUHANIA AVE 45, TURN RIGHT ONTO FIR AVE 10, TURN LEFT INTO AND ALONG BAUHANIA AVE 15, TURN LEFT INTO AND ALONG ALEXANDER AVE PICK UP AND DROP OFF EN ROUTE — PROCEED INTO AND ALONG COLLINGWOOD 184 44, TURN LEFT INTO AND ALONG ALEXANDER AVE PICK UP AND DROP OFF EN ROUTE — PROCEED INTO AND ALONG COLLINGWOOD 184 44, TURN LEFT INTO AND ALONG RALLY RD 36 —42 PICK UP AND DROP OFF EN ROUTE — TURN RIGHT INTO AND ALONG RETIFE ST 67 — 29, TURN LEFT INTO AND ALONG LONG REVELDT ST, TURN LEFT INTO AND ALONG VAN NIEKERK ST, TURN RIGHT INTO AND ALONG MC CULLUM RD 89 — 1, TURN RIGHT INTO AND ALONG LONG LAWENSKI DR, TURN LEFT INTO AND ALONG VAN NIEKERK ST, TURN RIGHT INTO AND ALONG LONG MAUREEN ST, TURN RIGHT INTO AND ALONG BAUHANIA SWE 12 — 10 AND ALONG MAUREEN ST, TURN LEFT INTO AND ALONG MORO LEONARD ST / BERMAN RD, TURN RIGHT INTO AND ALONG MORO LEONARD ST / BERMAN RD, TURN RIGHT INTO AND ALONG MORO MORO LEONARD ST / BERMAN RD, TURN RIGHT INTO AND ALONG MORO MORO MATISKI DR— PICK UP AND DROP OFF NEXT TO MARGATE PROVEN SOME STAND BACK, PROCEED TO LOUIS BOTHA AVE 2 — 26, TURN LEFT INTO AND ALONG MORO MARTISKI DR— PICK UP AND DROP OFF NEXT TO MARGATE PROVEN SOME PROVEN STAND RIGHT INTO AND ALONG MORO MATISKI DR— PICK UP AND DROP OFF NEXT TO MARGATE PROVEN SOME PROVEN STAND RIGHT INTO AND ALONG NORTH DR 27 -2, PROCEED TO SEAVIEW RD 67 -

RETURN ROUTE

RETURN TO GAMALAKHE TOWNSHIP GENERALLY ALONG THE FORWARD ROUTE IN REVERSE

KZPRERC2740533 - 1.5 GAMALAKHE TO SOUTH COAST MALL 12.2

FROM APPROVED TAXI RANK IN GAMALAKHE. TURN LEFT INTO AND ALONG RAY NKONYENI ROAD, PROCEED INTO AND ALONG RAY NKONYENI ROAD, AT THE TRAFFIC CIRCLE, YIELD LEFT, PROCEED INTO AND ALONG D2125 WHICH BECOMES P482, PROCEED WITH P482, TURN LEFT INTO AND ALONG P200, TURN RIGHT INTO AND ALONG P55, PROCEED WITH P55, TURN RIGHT ONTO ROUND ABOUT, TURN LEFT TO SOUTH COAST TOYOTA — PICK UP AND DROP OFF NEXT TO SOUTH COAST TOYOTA — RETURN AND TURN LEFT ONTO ROUND — ABOUT, TURN RIGHT INTO AND ALONG P55, TURN LEFT ONTO SOUTH COAST MALL PICK UP AND DROP OFF ZONE — PICK UP AND DROP OFF AT SOUTH COAST MALL.

RETURN TO GAMALAKHE TOWNSHIP GENERALLY ALONG THE FORWARD ROUTE IN REVERSE.

12.3 KZPBEBC2740582 - 1 6 GAMALAKHE TO SHELLY BEACH

FROM APPROVED TAXI RANK IN GAMALAKHE TOWNSHIP, TURN LEFT INTO AND ALONG RAY NKONYENI ROAD PROCEED WITH RAY NKONYENI ROAD, AT TRAFFIC, CIRCLE YIELD LEFT, PROCEED TO D2125 WHICH BECOMES P482, PROCEED WITH P482, CROSS P200 ONTO D202, TURN LEFT INTO AND ALONG R620 — PICK UP AND DROP OFF NEXT TO ST MICHAEL'S — ON — SEA, ABRIE SPIES, ESKOM AND AT SHELLY BEACH PICK UP AND DROP OFF

RETURN JOURNEY

RETURN TO GAMALAKHE TOWNSHIP GENERALLY FOLLOWING THE FORWARD ROUTE IN REVERSE.

12.4 KZPRERC2740631 - 1.7 GAMALAKHE TO EXT 3. 7 & 8

FORWARD JOURNEY

FROM APPROVED TAXI RANK IN GAMALAKHE, TURN LEFT INTO AND ALONG RAY NKONYENI ROAD, PROCEED WITH RAY NKONYENI ROAD, AT TRAFFIC CIRCLE YIELD LEFT, PROCEED INTO AND ALONG D2125 WHICH BECOMES P482, PROCEED WITH P482, TURN RIGHT INTO AND ALONG P200, PROCEED WITH P200, TURN LEFT INTO AND ALONG BOBBY LOCK, PROCEED TO SHEPSTONE AVENUE - PICK UP AND DROP OFF EN ROUTE — TURN LEFT INTO AND ALONG WARTSKI DR / ROOSEVELDT ST — PICK UP AND DROP OFF EN ROUTE — TURN RIGHT INTO AND ALONG ALONG ALONG AVENUE, TURN RIGHT INTO AND ALONG WINGATE AVENUE, TURN RIGHT INTO AND ALONG FIR AVE, TURN LEFT INTO AND ALONG AND ALONG FIR AVENUE, TURN RIGHT INTO AND ALONG FIR AVE, TURN RIGHT INTO AND ALONG FIR AVE, TURN RIGHT INTO AND ALONG BAUHANIA AVE 45, CROSS WINGATE AVE, PROCEED TO QUARRY RD — PICK UP AND DROP OFF EN ROUTE — TURN LEFT TO KWAMASINENGE / EXTENSION 8.

RETURN ROUTE

RETURN TO GAMALAKHE TOWNSHIP GENERALLY ALONG THE FORWARD ROUTE IN REVERSE.



LGKZNG43-2023-JAN

**REGION: ALL** 

### 12.5 KZPRERC2740778 - 1.1 GAMALAKHE TO MARGATE

#### FORWARD ROUTE

FROM APPROVED TAXI RANK IN GAMALAKHE TOWNSHIP, TURN LEFT INTO AND ALONG RAY NKONYENI RD, PROCEED WITH RAY NKONYENI RD, AT THE TRAFFIC CIRCLE YIELD LEFT, PROCEED INTO AND ALONG D2125 WHICH BECOMES P482, PROCEED WITH P482, TURN RIGHT INTO AND ALONG BUSHYVALE RD, TURN LEFT INTO AND ALONG BOBBY LOCK, TURN RIGHT INTO AND ALONG TEDDER AVE AND BACK PICK UP AND DROP OFF EN ROUTE TURN LEFT INTO AND ALONG LOUIS BOTHA AVE, TURN RIGHT INTO AND ALONG BOBBY LOCK, TURN RIGHT INTO AND ALONG LINKS RD, TURN LEFT INTO AND ALONG TEDDER AVE, TURN RIGHT INTO AND ALONG ROOSEVELDT ST, PASS SEASLOPE PICK UP AND DROP OFF AT SEASLOPE PROCEED WITH WARTSKI DR PICK UP AND DROP OFF NEXT TO MARGATE HOSPITAL AND SHOPRITE CHECKERS - TURN RIGHT INTO AND ALONG R620 ( MARINE DR ) PICK UP AND DROP OFF NEXT TO PICK N PAY TURN LEFT INTO MARGATE / EMOYENI TAXI RANK.

RETURN JOURNEY

RETURN TO GAMALAKHE TOWNSHIP GENERALLY ALONG THE FORWARD ROUTE IN REVERSE

#### 12.6 KZPRERC2740827 - 1.2 GAMALAKHE TO PORT SHEPSTONE / SHELLY BEACH

#### FORWARD ROUTE

FROM GAMALAKHE TOWNSHIP, PROCEED STRAIGHT TO ST MICHAEL'S USING KNOX GORE RD, TURN LEFT INTO AND ALONG MARINE DR, PROCEED WITH R629 PICK UP AND DROP OFF ALONG R620 TURN RIGHT INTO AND ALONG R102, TURN LEFT INTO AND ALONG BAZLEY ST PICK UP AND DROP OFF NEXT TO PORT SHEPSTONE HIGHS SCHOOL, PORT SHEPSTONE HOSPITAL, HIBISCUS HOSPITAL, TURN RIGHT INTO AND ALONG CONNOR ST, TURN LEFT INTO AND ALONG REYNOLDT ST, TURN LEFT INTO AND ALONG REYNOLDT ST, TURN LEFT INTO AND BENNIS SHEPSTONE ST PICK UP AND DROP OFF NEXT TO PORT SHEPSTONE JUNIOR / SENIOR PRIMARY, SUID NATAL HIGH SCHOOL RETURN AND TURN LEFT INTO AND ALONG RYDER ST PICK UP AND DROP OFF NEXT TO SHOPRITE AND TOTAL GARAGE TURN LEFT INTO AND ALONG ESCOMBE ST / NELSON MANDELA DR, TURN RIGHT INTO PORT SHEPSTONE TAXI RANK.

**RETURN JOURNEY** 

RETURN TO GAMALAKHE TOWNSHIP GENERALLY ALONG THE FORWARD ROUTE IN REVERSE.

#### 12.7 KZPRERC2740876 - 1.3 GAMALAKHE TO PORT SHEPSTONE

#### FORWARD ROUTE

FROM APPROVED TAXI RANK IN GAMALAKHE, TURN RIGHT INTO AND ALONG RAY NKONYENI RD, ( D916) PICK UP AND DROP OFF AT LNKULU, EMQOLOMBENI, NSANGWINI, MADLALA, OKHALWENI, THAFENI, QINABOUT, MSIKABA, RETURN AND PROCEED INTO AND ALONG D916, TURN LEFT INTO AND ALONG L1025 AND BACK TO D916, AT THE TRAFFIC CIRCLE YIELD LEFT, PROCEED INTO AND ALONG D2125, WHICH BECOMES P482, TURN LEFT INTO AND ALONG P200 PICK UP AND DROP OFF EN ROUTE TURN RIGHT INTO AND ALONG N2, TURN LEFT INTO AND ALONG MAIN HARDING RD (P196) TURN LEFT INTO PORT SHEPSTONE TAXI RANK.

RETURN JOURNEY

RETURN TO GAMALAKHE TOWNSHIP GENERALLY ALONG THE FORWARD ROUTE IN REVERSE.

### 12.8 KZPRERC2740925 - 1.4 GAMALAKHE TO PORT SHEPSTONE

### FORWARD ROUTE

FROM APPROVED TAXI RANK IN GAMALAKHE, TURN LEFT INTO AND ALONG RAY NKONYENI RD ( D916 ), AT THE TRAFFIC CIRCLE YIELD LEFT, PROCEED TO D2125 WHICH BECOMES P482, PROCEED TO LAMALIA, TURN LEFT INTO AND ALONG BUSHYVALE RD PICK UP AND DROP OFE PROUTE PROCEED WITH BUSHYVALE RD, TURN LEFT INTO AND ALONG N2 AND BACK PICK UP AND DROP OFF NEXT TO MERLEWOOD SECONDARY, HLANGANANI PRIMARY / MERLEWOOD PRE- PRIMARY, MARBURG SECONDARY, MARBURG PRIMARY, RA ENGAR PRIMARY, JAI HIND PRIMARY TURN LEFT INTO AND ALONG UMZIMKHULU SUGAR MILL RD (P464), TURN RIGHT INTO AND ALONG PELICAN / ALBERSVILLE RD PICK UP AND DROP OFF NEXT TO JAI HIND AND PORT SHEPSTONE SECONDARY PROCEED WITH ABERSVILLE RD, TURN RIGHT INTO AND ALONG MBANGO VALLEY RD AND BACK PICK UP AND DROP OFF NEXT TO PORT SHEPSTONE PRIMARY - TURN RIGHT INTO AND ALONG MEMORIAL / REYNOLDT ST, TURN RIGHT INTO AND ALONG DENNIS SHEPSTONE ST - PICK UP AND DROP OFF NEXT TO PORT SHEPSTONE JUNIOR / SENIOR PRIMARY, SUID - NATAL HIGH SCHOOL RETURN AND TURN LEFT INTO AND ALONG RYDER ST, PROCEED INTO PORT SHEPSTONE TAXI RANK.

RETURN JOURNEY

RETURN TO GAMALAKHE TOWNSHIP GENERALLY ALONG THE FORWARD ROUTE IN REVERSE.

### 12.9 KZPRERC2740974 - 1, 5 GAMALAKHE TO MARGATE / IZOTSHA / IVUNGU /ST MICHAELS / SHELLY BEACH

### FORWARD ROUTE

FROM APPROVED TAXI RANK IN GAMALAKHE, TURN RIGHT INTO AND ALONG D916 - PICK UP COMMUTERS AT LNKULU, GUGULETHU, EMQOLOMBENI, NSANGWINI, QINABOUT, ESIGEDLENI, KWAXABA, KWAMADLALA USING D916, RETURN AND TURN LEFT INTO AND ALONG L1025 PICK UP COMMUTERS AT MSIKABA, TURN RIGHT ONTO P55, TURN RIGHT ONTO R620, PROCEED TO MARGATE / EXT 3, 7 & 8 OR ALTERNATIVELY FROM D916 PROCEED ONTO D21251 / P482, TURN LEFT ONTO P200 PICK UP AND DROP OFF EN ROUTE TURN RIGHT ONTO R39 / P55 / LZOTSHA RD, TURN RIGHT INTO AND ALONG R620 / MARINE DR , OR ALTERNATIVELY FROM LZOTSHA PROCEED WITH P200, TURN RIGHT INTO AND ALONG N2, TURN LEFT INTO AND ALONG P196 PICK UP AND DROP OFF EN ROUTE TURN RIGHT ONTO R102, TURN LEFT ONTO R620 – PICK UP AND DROP OFF EN ROUTE PROCEED TO SHELY BEACH PICK UP AND DROP OFF OPPOSITE ESKOM, SURF BAY, ST MICHAEL'S, LVUNGU, MANABA TURN LEFT ONTO MARINE DR, TURN RIGHT INTO AND ALONG UPLANDS / ERASMUS RD PICK UP AND DROP OFF OPPOSITE OLD PRICE AND PRIDE, MARGATE POLICE STATION, PICK N PAY, CHECKERS, MARGATE PRIVATE HOSPITAL - PROCEED ONTO WARTSKI / LAWENSKI DR - TURN LEFT ONTO ROOSEVELDT / TEDDER / JELLICOE AVE, R620, TURN LEFT INTO MARGATE / EMOYENI TAXI RANK.

### RETURN JOURNEY

RETURN TO GAMALAKHE TOWNSHIP GENERALLY ALONG THE FORWARD ROUTE IN REVERSE USING MAINLY R620, R102, P196, P200 AND P482 / D2125 AND D916.



LGKZNG43-2023-JAN

**REGION: ALL** 

### 12.10 KZPRERC2741366 - 1.1 GAMALAKHE TO PORT SHEPSTONE

#### FORWARD JOURNEY

FROM APPROVED TAXI RANK IN GAMALAKHE, TURN LEFT INTO AND ALONG RAY NKONYENI ROAD ( 0916 PROCEED WITH RAY NKONYENI ROAD, AT TRAFFIC CIRCLE, YIELD LEFT, PROCEED INTO AND ALONG D2125 OR ALTERNATIVELY, FROM APPROVED TAXI RANK IN GAMALAKHE TOWNSHIP, TURN RIGHT INTO AND ALONG RAY NKONYENI ROAD, TURN RIGHT INTO AND ALONG 11025 — PICK UP AND DROP OFF EN ROUTE — PROCEED WITH L 1025, RETURN AND TURN LEFT INTO AND ALONG 02125, WHICH BECOMES PA\$2, PROCEED WITH PA\$2, TURN LEFT INTO AND ALONG P200 — PICK UP AND DROP OFF NEXT TO IZOTSHA PRIMARY — PROCEED WITH P200 — PICK UP AND DROP OFF ALONG P200 EG IZOTSHA, EMNOAMULEZWENI, SKOGHEIM — TURN LEFT INTO AND ALONG N2 — PICK UP AND DROP OFF NEXT TO HANGANANI PRIMARY — RETURN TO N2 AND TURN LEFT INTO AND ALONG PADLED WITH N2 — PICK UP AND DROP OFF NEXT TO HANGANANI PRIMARY — RETURN TO N2 AND TURN LEFT INTO AND ALONG PINE ST — PICK UP AND DROP OFF NEXT TO MERLEWOOD PRIMARY AND MERLEWOOD PRE-PRIMARY — RETURN TO WATTLE DR, TURN LEFT INTO AND ALONG PALM DR, N2, PROCEED TO MARBURG — PICK UP AND DROP OFF EN ROUTE — TURN LEFT INTO AND ALONG N2, P196 (MAIN HARDING RD ) — PICK UP AND DROP OFF EN ROUTE — PROCEED WITH P196, TURN LEFT INTO AND ALONG SLIPWAY ST, TURN RIGHT INTO PORT SHEPSTONE TAXI RANK

#### RETURN JOURNEY

FROM APPROVED TAXI RANK IN PORT SHEPSTONE, TURN LEFT INTO AND ALONG SLIPWAY ST, TURN RIGHT INTO AND ALONG P196 (MAIN HARDING RD TURN RIGHT INTO AND ALONG N2 — PICK UP AND DROP OFF NEXT TO MERLEWOOD SECONDARY — PROCEED WITH N2 — PICK UP AND DROP OFF NEXT TO HLANGANANI PRIMARY — RETURN INTO AND ALONG N2, TURN LEFT INTO AND ALONG PALM DR, WATTLE OR, TURN RIGHT INTO AND ALONG PINE ST— PICK UP AND DROP OFF NEXT TO MERLEWOOD PRIMARY AND MERLEWOOD PRE — PRIMARY, RETURN AND TURN LEFT INTO AND ALONG PINE ST— PICK UP AND DROP OFF ALONG P200 — PROCEED INTO AND ALONG P200, TURN RIGHT INTO AND ALONG P200, TURN RIGHT INTO AND ALONG P482, PROCEED TO D2125 / RAY NKONYENI ROAD, TURN RIGHT INTO AND ALONG L 025, PROCEED WITH LL 025 PICK UP AND DROP OFF ALONG 1.41025 — RETURN AND TURN RIGHT INTO AND ALONG D916, TURN LEFT INTO AND ALONG DL 089 — PICK UP AND DROP OFF ALONG DL 089 — RETURN AND TURN ALONG D916, TURN RIGHT INTO AND ALONG A2413, A2410, A2409, A2408, A2407 — PICK UP AND DROP OFF R NOUTE

### 12.11 KZPRERC2741366/1 - 1.1 GAMALAKHE TO PORT SHEPSTONE

#### ALTERNATE ROUTE 1

FROM APPROVED TAXI RANK IN GAMALAKHE, FOLLOW ROUTE AS PER 1.1 ABOVE UP TO SKOGHEIM, TURN RIGHT INTO AND ALONG D440 TO CRESTON COLLEGE — PICK UP AND DROP OFF ALONG D440 — TURN LEFT INTO AND ALONG MARINE DR PICK UP AND DROP OFF ALONG R620 — TURN RIGHT INTO AND ALONG RI 02, TURN LEFT INTO AND ALONG BAZLEY ST — PICK UP AND DROP OFF NEXT TO PORT SHEPSTONE HOSPITAL — RETURN INTO AND ALONG BAZLEY ST — TURN RIGHT INTO AND ALONG CONNOR ST, TURN LEFT INTO AND ALONG REYNOLDT ST, TURN LEFT INTO AND ALONG DENNIS SHEPSTONE ST — PICK UP AND DROP OFF NEXT TO PORT SHEPSTONE JUNIOR / SENIOR PRIMARY — PROCEED WITH DENNIS SHEPSTONE ST, TURN LEFT INTO AND ALONG VOORTREKKER ST — PICK UP AND DROP NEXT TO SUID — NATAL HIGH SCHOOL —RETURN AND TURN LEFT INTO AND ALONG DENNIS SHEPSTONE ST, TURN LEFT INTO AND ALONG RYDER ST — PICK UP AND DROP OFF NEXT TO SHOPRITE AND TOTAL GARAGE, PROCEED INTO PORT SHEPSTONE TAXI RANK.

RETURN JOURNEY

RETURN TO GAMALAKHE TOWNSHIP GENERALLY ALONG THE FORWARD ROUTE IN REVERSE.

### 12.12 KZPRERC2741366/2 - 1.1 GAMALAKHE TO PORT SHEPSTONE

### ALTERNATE ROUTE 2

FROM APPROVED TAXI RANK IN GAMALAKHE, FOLLOW ROUTE AS PER 1.1 ABOVE UP TO MARBURG, PROCEED INTO AND ALONG P464, PROCEED TO WHITE CITY — PICK UP AND DROP OFF NEXT TO COVENANT CHURCH — PROCEED INTO AND ALONG STRELITZIARD ST — PICK UP AND DROP OFF EN ROUTE — RETURN TO WHITE CITY, CROSS P464 AND JOIN PELICAN ST, TURN RIGHT ONTO ALBERSVILLE RD — PICK UP AND DROP OFF NEXT JAI HIND AND PORT SHEPSTONE SECONDARY — PROCEED WITH ALBERSVILLE RD, TURN LEFT INTO AND ALONG MEMORIAL / REYNOLDT ST, TURN RIGHT INTO AND ALONG RYDER ST INTO PORT SHEPSTONE TAXI RANK

OR

### ALTERNATIVELY

FROM APPROVED TAXI RANK IN GAMALAKHE FOLLOW ROUTE AS PER 1.1 ABOVE UP TO SKOGHEIM, TURN LEFT INTO AND ALONG D247, DL 014—
PICK UP AND DROP OFF EN ROUTE— PROCEED WITH DL 014 AND TURN RIGHT INTO AND ALONG N2— PICK UP AND DROP OFF EN ROUTE— TURN
LEFT INTO AND ALONG PL 96, TURN LEFT INTO AND ALONG SLIPWAY ST, TURN RIGHT INTO PORT SHEPSTONE TAXI RANK.

RETURN JOURNEY

RETURN TO GAMALAKHE TOWNSHIP GENERALLY ALONG THE FORWARD ROUTE IN REVERSE

### 12.13 KZPRERC2741366/3 - 1.1 GAMALAKHE TO PORT SHEPSTONE

### ALTERNATE ROUTE 3

FROM APPROVED TAXI RANK IN GAMALAKHE TOWNSHIP, FOLLOW ROUTE AS PER 1.1 ABOVE UP TO IZOTSHA,
TURN RIGHT INTO AND ALONG P55, TURN RIGHT ONTO ROUND -- ABOUT, TURN LEFT ONTO SOUTH COAST TOYOTA -- PICK UP AND DROP OFF NEXT
TO SOUTH COAST TOYOTA -- RETURN ONTO ROUND -- ABOUT, TURN RIGHT INTO AND ALONG P55 -- PICK UP AND DROP OFF EN ROUTE -- TURN
LEFT INTO AND ALONG R620, TURN LEFT INTO AND ALONG UMDONI ST / SANDDUNE LN AND BACK -- PICK UP AND DROP OFFEN ROUTE
-- TURN LEFT INTO AND ALONG ENTERPROSE / LALA RD, TURN RIGHT INTO AND ALONG RANGE RD, LALA RD, ALESUND RD PICK UP AND DROP OFF
NEXT TO RADIO SUNNY SOUTH, UGU MUNICIPALITY DISASTER MANAGEMENT CENTRE -- PROCEED WITH N2, TURN LEFT INTO AND ALONG QUARRY
RD, JOIN MITCHELL DR, PROCEED INTO AND ALONG DENNIS SHEPSTONE ST, TURN LEFT INTO AND ALONG RYDER ST, PROCEED INTO PORT
SHEPSTONE TAXI RANK

OR

### ALTERNATIVELY

FROM APPROVED TAXI RANK IN GAMALAKHE FOLLOW ROUTE AS PER 1.1 UP TO D916, TURN RIGHT INTO AND ALONG LL 025 — PICK UP AND DROP OFF ALONG LL 025 — TURN RIGHT INTO AND ALONG P55, PROCEED WITH P55 AND TURN LEFT INTO AND ALONG P200, TURN RIGHT INTO AND ALONG N2 — PICK UP AND DROP OFFEN ROUTE — TURN LEFT INTO AND ALONG MAIN HARDING RD — PICK UP AND DROP OFF ALONG P 196, TURN LEFT INTO AND ALONG SLIPWAY ST, TURN RIGHT INTO PORT SHEPSTONE TAXI RANK.

RETURN JOURNEY

FROM APPROVED TAXI RANK IN PORT SHEPSTONE RETURN TO GAMALAKHE TOWNSHIP GENERALLY ALONG THE FORWARD ROUTE IN REVERSE.



LGKZNG43-2023-JAN

**REGION: ALL** 

### 12.14 KZPRERC2741366/4 - 1.1 GAMALAKHE TO PORT SHEPSTONE

#### ALTERNATE ROUTE 4

FROM APPROVED TAXI RANK IN GAMALAKHE, FOLLOW ROUTE AS PER 1.1 ABOVE UP TO IZOTSHA, TURN RIGHT INTO AND ALONG P55, TURN LEFT INTO AND ALONG ROBIN RD / STRELITZIA RD / JACARANDA RD, PROCEED INTO AND ALONG STOTT ST, TURN LEFT INTO AND ALONG R620 — PICK UP AND DROP OFF ALONG R620 - TURN LEFT INTO AND ALONG LENA RD / HARRISON DR, TURN LEFT INTO AND ALONG UMDONI RD 7, TURN RIGHT INTO AND ALONG SEAWARD LN 57, KING HARON RD 5, R620, R102 —PICK UP AND DROP OFF REXT TO SPAR SUPERMARKET AND ALONG ABINGDON ST - RETURN AND TURN RIGHT INTO AND ALONG BINGDON ST - RETURN AND TURN RIGHT INTO AND ALONG OLD DURBAN RD OR MGAZI AVENUE, PROCEED TO PARK RD OR TURN LEFT INTO AND ALONG MICHWOOD RD, TURN RIGHT INTO AND ALONG MKHUHLWA RD / MDONI RD, TURN RIGHT INTO AND ALONG RETHMAN DR, R102 OR FROM RETHMAN DR. PROCEED AND TURN RIGHT INTO AND ALONG COMMERCIAL RD, PROCEED AND TURN LEFT INTO AND ALONG ROMERCIAL RD, PROCEED MID TURN RIGHT INTO AND ALONG ROMERCIAL RD, PROCEED WITH R102, TURN RIGHT INTO AND ALONG AIKEN ST — PICK UP AND DROP OFF ALONG R102 — PROCEED WITH P102, TURN RIGHT INTO AND ALONG P646 — PROCEED WITH P464, TURN LEFT ONTO PELICAN ST, TURN RIGHT INTO AND ALONG ALBERSVILLE RD — PICK UP AND DROP OFF ALONG P165 — PROCEED WITH P6102, TURN RIGHT INTO AND ALONG RESON MANDELA DR / RYDER ST INTO PORT SHEPSTONE TAXI RANK.

RETURN JOURNEY

FROM PORT SHEPSTONE TAXI RANK RETURN TO GAMALAKHE TOWNSHIP GENERALLY ALONG THE FORWARD ROUTE IN REVERSE.

#### 12.15 KZPRERC2741366/5 - 1.1 GAMALAKHE TO PORT SHEPSTONE

#### ALTERNATE ROUTE 5

FROM APPROVED TAXI RANK IN GAMALAKHE TOWNSHIP, FOLLOW ROUTE AS PER 1.1 ABOVE UP TO IZOTSHA, TURN RIGHT INTO AND ALONG P55, PROCEED WITH P55, TURN LEFT INTO AND ALONG R61, EXIT FREEWAY AT MARBURG, TURN LEFT INTO AND ALONG N2, TURN LEFT INTO AND ALONG PROTEA ST, CROSS P464, PROCEED INTO AND ALONG DAIRY ST, TURN RIGHT INTO AND ALONG FRIESLAND DR, TURN LEFT INTO AND ALONG OCEAN VIEW TO RA ENGAR PRIMARY — PICK UP AND DROP OFF EN RETURN AND TURN LEFT INTO AND ALONG CRESCENT ST, CROSS P464, TURN LEFT INTO AND ALONG DEEP VALE RD / ANDREASON ST — PICK UP AND DROP OFF ALONG ANDREASON ST — TURN RIGHT INTO AND ALONG MEMORIAL ST / REYNOLDT ST / P196 / MANDELA EXTENSION AND RYDER ST INTO PORT SHEPSTONE TAXI RANK.

RETURN JOURNEY

RETURN TO GAMALAKHE TOWNSHIP GENERALLY ALONG THE FORWARD ROUTE IN REVERSE.

#### 12.16 KZPRERC2742493 - 1.4 GAMALAKHE TO MARGATE

#### ALTERNATE ROUTE 1

### FORWARD JOURNEY

FROM APPROVED TAXI RANK IN GAMALAKHE, FOLLOW ROUTE AS PER 1.4 ABOVE UP TO D916, TURN LEFT INTO AND ALONG D1089, RETURN AND TURN LEFT INTO AND ALONG D916 — PICK UP AND DROP OFF AT GUGULETHU, SANGWENI, OKHALWENI, ENSANGWINI,EMQOLOMBENI, AND KWAMADLALA — TURN RIGHT INTO AND ALONG A2407, A2408, A2409, A2410 AND A2413, RETURN AND PROCEED INTO AND ALONG D916, TURN LEFT INTO AND ALONG L1025 — PICK UP AND DROP OFF EN ROUTE PROCEED AND TURN RIGHT INTO AND ALONG P55, R620 PICK UP AND DROP OFF ALONG R620, TURN LEFT INTO AND ALONG MARINE DR — TURN RIGHT INTO AND ALONG UPLANDS / ERASMUS ST— PICK UP AND DROP OFF NEXT TO PAVILLION AND MARGATE POLICE STATION — TURN LEFT INTO AND ALONG R620, TURN LEFT INTO EMOYENI TAXI RANK OR ALTERNATIVELY FROM APPROVED TAXI RANK IN GAMALAKHE, FOLLOW ROUTE AS PER 1.4 ABOVE UP TO P55 (SOUTH COAST MALL), TURN RIGHT INTO AND ALONG BUCKINGHAM RD, TURN LEFT INTO AND ALONG MITCHELL / GREY / QUEEN ST, TURN RIGHT INTO AND ALONG BUGLE RD, TURN LEFT INTO AND A LONG BEACH ST, TURN RIGHT INTO AND ALONG R620 — PICK UP AND DROP OFF ALONG R620 PROCEED WITH R620, TURN LEFT INTO EMOYENI TAXI RANK

RETURN JOURNEY

RETURN TO GAMALAKHE GENERALLY ALONG THE FORWARD ROUTE IN REVERSE

### 12.17 KZPRERC2742493/2 - 1.4 GAMALAKHE TO MARGATE

### ALTERNATE ROUTE 3

### FORWARD JOURNEY

FROM APPROVED TAXI RANK IN GAMALAKHE, FOLLOW ROUTE AS PER ROUTE 1.4 ABOVE UP TO LAMALIA, TURN RIGHT INTO AND ALONG P200, TURN LEFT INTO AND ALONG WINGATE AVE, TURN RIGHT INTO AND ALONG P200, TURN LEFT INTO AND ALONG WINGATE AVE, TURN RIGHT INTO AND ALONG PETER RD, TURN RIGHT INTO AND ALONG CHRISTOPHER RD, TURN RIGHT INTO AND ALONG BONZAIER ST 20, TURN RIGHT INTO AND ALONG FREDERICK RD 79, 49, 26, TURN LEFT INTO AND ALONG VAN RIEBEECK ST 51, 94, TURN LEFT INTO AND ALONG BONZAIER ST 20, TURN RIGHT INTO AND ALONG FREDERICK RD 79, 49, 26, TURN LEFT INTO AND ALONG VAN RIEBEECK ST 51, 94, TURN LEFT INTO AND ALONG LOUIS BOTHA 8 TO LEONARD RD 53, TURN LEFT INTO AND ALONG SHEPSTONE AVE — PICK UP AND DROP OFF NEXT TO SEASLOPE, MARGATE SPORT'S SCHOOL — TURN LEFT INTO AND ALONG LAWENSKI DR, TURN RIGHT INTO AND ALONG O'RELLY RD, TURN LEFT INTO AND ALONG HARCOURT ST, TURN LEFT INTO AND ALONG KRUGER RD, TURN LEFT INTO AND ALONG BROWN'S RD, AND BACK TURN RIGHT INTO AND ALONG STEYNS RD, PROCEED TO MOURANTE RD, TURN RIGHT INTO AND ALONG HARCOURT ST, TURN RIGHT INTO AND ALONG WINDSOR AVE 1 TO ELGIN PL. CARILSE CRESC, TURN RIGHT INTO AND ALONG TURNBULL RD — PICK UP AND DROP OFF EN ROUTE — CROSS R620 AND JOIN NATIONAL RD 197, 185 TO MARINE DR 197, 160, TURN LEFT INTO AND ALONG MARINE DR 197, 180, TURN LEFT INTO AND ALONG CHIRCHLY TURN LEFT INTO AND ALONG BROWS RD, TURN LEFT INTO AND ALONG CHURCHILL RD 60, TURN LEFT INTO AND ALONG BROWS RD, 5, 45, TURN LEFT INTO AND ALONG R620 — PICK UP AND DROP OFF REXT TO PICK N PAY — TURN LEFT INTO AND ALONG BRASMUS RD 5, 45, TURN LEFT INTO AND ALONG CHURCHILL RD 60, TURN LEFT INTO AND ALONG BRASMUS RD 5, 45, TURN LEFT INTO AND ALONG PICK N PAY — TURN LEFT INTO EMOYENI TAXI RANK.

### RETURN ROUTE

RETURN TO GAMALAKHE GENERALLY ALONG THE FORWARD ROUTE IN REVERSE.



LGKZNG43-2023-JAN

**REGION: ALL** 

12.18 KZPRERC2742493/3 - 1.4 GAMALAKHE TO MARGATE

ALTERNATE ROUTE 4

FORWARD JOURNEY

FROM APPROVED TAXI RANK IN GAMALAKHE, FOLLOW ROUTE AS PER ROUTE 1.4 UP TO LAMALIA, TURN RIGHT INTO AND ALONG P200, TURN RIGHT INTO AND ALONG P520, TURN RIGHT INTO AND ALONG D337, PROCEED TO MZOBE RD — PICK UP AND DROP OFF EN ROUTE — RETURN AND PROCEED WITH MZOBE RD, TURN LEFT INTO AND ALONG D337 / P520, TURN RIGHT INTO AND ALONG P200, TURN LEFT INTO AND ALONG BOBBY LOCK, TURN LEFT ONTO ONTO LINKS RD / TEDDER AVE, PROCEED AND TURN LEFT ONTO ALEXANDER AVE, TURN RIGHT ONTO MAGATE AVE, TURN LEFT ONTO QUARRY RD — PICK UP AND DROP OFF AT EXTENSION 8 — RETURN AND TURN LEFT INTO AND ALONG SEASLOPE RD, TURN RIGHT ONTO R620 — PICK UP AND DROP OFF ALONG R620 - TURN LEFT INTO AND ALONG MARINE DR— PICK UP AND DROP OFF EN ROUTE — TURN RIGHT ONTO UPLANDS / ERASMUS RD — PICK UP AND DROP OFF NEXT TO PICK UP AND DROP OFF NEXT TO PICK UP AND DROP OFF NEXT TO PICK UP AND LORG R620 — PICK UP AND DROP OFF NEXT TO PICK UP AND LORG R620 — PICK UP AND DROP OFF NEXT TO PICK UP AND LORG R620 — PICK UP AND DROP OFF NEXT TO PICK UP AND LORG R620 — PICK UP AND DROP OFF NEXT TO PICK UP AND LORG R620 — PICK UP AND DROP OFF NEXT TO PICK UP AND LORG R620 — PICK UP AND DROP OFF NEXT TO PICK UP AND LORG R620 — PICK UP AND DROP OFF NEXT TO PICK UP AND LORG R620 — PICK UP AND DROP OFF NEXT TO PICK UP AND LORG R620 — PICK UP AND DROP OFF NEXT TO PICK UP AND LORG R620 — PICK UP AND DROP OFF NEXT TO PICK UP AND LORG R620 — PICK UP AND DROP OFF NEXT TO PICK UP AND LORG R620 — PICK UP AND DROP OFF NEXT TO PICK UP AND LORG R620 — PICK UP AND DROP OFF NEXT TO PICK UP AND LORG R620 — PICK UP AND DROP OFF NEXT TO PICK UP AND LORG R620 — PICK UP AND DROP OFF NEXT TO PICK UP AND LORG R620 — PICK UP AND DROP OFF NEXT TO PICK UP AND LORG R620 — PICK UP AND DROP OFF NEXT TO PICK UP AND LORG R620 — PICK UP AND DROP OFF NEXT TO PICK UP AND LORG R620 — PICK UP AND LORG R620 — PICK UP AND LORG R620 — PICK UP AND LORG R620 — PICK UP AND LORG R620 — PICK UP AND LORG R620 — PICK UP AND LORG R620 — PICK UP AND LORG R620 — PICK UP AND LORG R620 — PICK UP AND LORG R620 —

RETURN JOURNEY

RETURN TO EXT 3 & 7, KWANOSITHA AND GAMALAKHE GENERALLY ALONG THE FORWARD ROUTE IN REVERSE.

12.19 KZPRERC2742493/4 - 1.4 GAMALAKHE TO MARGATE

ALTERNATE ROUTE 5

FORWARD JOURNEY

FROM GAMALAKHE TAXI RANK, FOLLOW ROUTE AS PER 1.4 UP TO LAMALIA, TURN RIGHT ONTO AND ALONG P200, PICK UP AND DROP OFF NEXT TO LUSTRE PLATING, EZINSIMBINI, AND CHRISTIAN COLLEGE TURN LEFT INTO AND ALONG PIONEER RD / TOMLEY RD / KEMBLE RD, PROCEED TO PIONEER RD, TURN LEFT INTO AND ALONG JULIA RD, TURN RIGHT INTO AND ALONG CHARLES ADAMS RD, TURN LEFT INTO AND ALONG JOHN CRANE RD, TURN LEFT INTO AND ALONG CAPTAIN DAVIES RD, TURN RIGHT INTO AND ALONG HALSTERD RD, TURN LEFT INTO AND ALONG SETTLERS RD, RETURN TO CAPTAIN DAVIES RD, TURN RIGHT INTO AND ALONG JOHN CAVE RD — PICK UP AND DROP OFF EN ROUTE — PROCEED TO CHIDDINGSTONE RD, RETURN TO PIONEER RD, TURN LEFT INTO AND ALONG P35 - PICK UP AND DROP OFF EN ROUTE - PROCEED AND TURN RIGHT INTO AND ALONG P200, TURN LEFT INTO AND ALONG R620 / MARINE DR. PROCEED TO MARGATE TAXI RANK.

RETURN JOURNEY

RETURN TO GAMALAKHE GENERALLY ALONG THE FORWARD ROUTE IN REVERSE.

12.20 KZPRERC2742591 - 1.2 GAMALAKHE TO PORT SHEPSTONE

FORWARD JOURNEY

FROM APPROVED TAXI RANK IN GAMALAKHE, TURN RIGHT INTO AND ALONG RAY NKONYENI ROAD / S MAVUNDLA RD — PICK UP AND DROP OFF EN ROUTE PROCEED TO MZOBE RD, TURN LEFT INTO AND ALONG D337, P520, P200, TURN RIGHT INTO AND ALONG WINGATE AVENUE, TURN LEFT INTO AND ALONG QUARRY RD — PICK UP AND DROP OFF EN ROUTE — RETURN AND TURN LEFT INTO AND ALONG QUARRY RD — PICK UP AND DROP OFF EN ROUTE — RETURN AND PROCEED WITH QUARRY RD, TURN LEFT INTO AND ALONG SEASLOPE RD / WINGATE AVENUE / R61, EXIT TURN RIGHT INTO AND ALONG LEPT INTO AND ALONG SILPWAY ST, TURN RIGHT INTO PORT SHEPSTONE TAXI RANK OR ALTERNATIVELY FOLLOW ROUTE AS PER 1.2 ABOVE UP TO QUARRY RD, TURN RIGHT INTO AND ALONG SILPWAY ST, TURN RIGHT INTO PORT SHEPSTONE TAXI RANK OR ALTERNATIVELY FOLLOW ROUTE AS PER 1.2 ABOVE UP TO QUARRY RD, TURN RIGHT INTO AND ALONG WINGATE AVENUE, TURN LEFT INTO AND ALONG ALEXANDER AVENUE, TURN RIGHT INTO AND ALONG JELLICOE / TEDDER AVENUE PICK UP AND DROP OFF EN ROUTE — TURN LEFT INTO AND ALONG ALEXANDER AVENUE, TURN RIGHT INTO AND ALONG SELVELOT ST / CHRISTOPHER ST / LIONEL ST — PICK UP AND DROP OFF NEXT TO MIDDLE SCHOOL — TURN LEFT INTO AND ALONG LOUIS BOTHA AVENUE, TURN RIGHT INTO AND ALONG WARTSKI / LAWENSKI DR, PROCEED WITH WARTSKI DR — PICK UP AND DROP OFF NEXT TO SEASIOPE, MARGATE HOSPITAL, CHECKERS — PROCEED TO ERASMUS ST — PICK UP AND DROP OFF NEXT TO MARGATE POLICE STATION AND PAVILLION — TURN LEFT INTO AND ALONG UPLANDS RD, MARINE DR — PICK UP AND DROP OFF NEXT TO SOUTH COAST TOYOTA — RETURN AND TURN RIGHT INTO AND ALONG R620 — TURN LEFT INTO AND ALONG R55 — PICK UP AND DROP OFF NEXT TO SOUTH COAST TOYOTA — RETURN AND TURN RIGHT INTO AND ALONG R620 — TURN LEFT INTO AND ALONG R620 — TURN LEFT INTO AND ALONG R620 — TURN LEFT INTO AND ALONG R620 — PICK UP AND DROP OFF NEXT TO SOUTH COAST TO YOTA — RETURN AND TURN RIGHT INTO AND ALONG R620 — TURN RIGHT INTO AND ALONG R502 — PICK UP AND DROP OFF NEXT TO PICK UP AND DROP OFF NEXT TO PICK UP AND DROP OFF NEXT TO PICK UP AND DROP OFF NEXT TO PICK UP AND DROP OFF NEXT TO PICK UP AND

12.21 KZPRERC2742738 - 1.3 GAMALAKHE TO PORT SHEPSTONE

FORWARD JOURNEY

FROM APPROVED TAXI RANK IN GAMALAKHE, TURN LEFT INTO AND ALONG RAY NKONYENI ROAD, PROCEED TO TRAFFIC CIRCLE, YIELD LEFT, PROCEED TO D2125 WHICH BECOMES P482, PROCEED TO LAMALIA, TURN RIGHT INTO AND ALONG P200, TURN LEFT INTO AND ALONG WINGATE AVENUE / QUARRY RD — PICK UP AND DROP OFF AT EXTENSION 8 — RETURN AND TURN LEFT INTO AND ALONG WINGATE AVENUE / SEASLOPE RD, JOIN R61, EXIT FREEWAY AT MARBURG, TURN LEFT INTO AND ALONG RY, TURN RIGHT INTO AND ALONG WINGATE AVENUE / SEASLOPE RD, JOIN R61, EXIT FREEWAY AT MARBURG, TURN LEFT INTO AND ALONG RY, TURN RIGHT INTO AND ALONG WINGATE AVENUE PAND DROP OFF EN ROUTE — TURN LEFT INTO AND ALONG SLIPWAY RD TURN RIGHT INTO PORT SHEPSTONE TAXI RANK OR ALTERNATIVELY FROM APPROVED TAXI RANK IN GAMALAKHE, FOLLOW ROUTE AS PER 1,3 ABOVE UP TO QUARRY RD, TURN RIGHT INTO AND ALONG WINGATE AVENUE, TURN LEFT INTO AND ALONG ALEXANDER AVENUE, TURN RIGHT INTO AND ALONG JELLICOE / TEDDER AVENUE — PICK UP AND DROP OFF ALONG JELLICOE / TEDDER AVENUE — PICK UP AND DROP OFF ALONG JELLICOE / TEDDER AVENUE — PICK UP AND DROP OFF ALONG JELLICOE / TEDDER AVENUE — PROCEED INTO AND ALONG SERSAMUS RD PICK UP AND DROP OFF AT SEASLOPE / MARGATE HOSPITAL / CHECKERS — PROCEED INTO AND ALONG SERSAMUS RD PICK UP AND DROP OFF AT SEASLOPE / MARGATE HOSPITAL / CHECKERS — PROCEED INTO AND ALONG SERSAMUS RD PICK UP AND DROP OFF REXT TO SHOPRITE, PRICE AND PRIDE — TURN LEFT INTO AND ALONG MARINE DR, PROCEED WITH MARINE DR — PICK UP AND DROP OFF REXT TO SHOPRITE, PRICE AND PRIDE — TURN LEFT INTO AND ALONG MARINE DR, PROCEED WITH MARINE DR — PICK UP AND DROP OFF ALONG MARINE DR — PICK UP AND DROP OFF ALONG MARINE DR — PICK UP AND DROP OFF ALONG MARINE DR — PICK UP AND DROP OFF ALONG MARINE DR — PICK UP AND DROP OFF ALONG MARINE DR — PICK UP AND DROP OFF ALONG MARINE DR — PICK UP AND DROP OFF ALONG MARINE DR — PICK UP AND DROP OFF ALONG MARINE DR — PICK UP AND DROP OFF ALONG MARINE DR — PICK UP AND DROP OFF ALONG MARINE DR — PICK UP AND DROP OFF ALONG MARINE DR — PICK UP AND DROP OFF ALONG MARINE DR — PICK UP AN



LGKZNG43-2023-JAN

**REGION: ALL** 

12.22 KZPRERC2742836 - 1.4 GAMALAKHE TO MARGATE

FORWARD JOURNEY

FROM APPROVED TAXI RANK IN GAMALAKHE TURN RIGHT INTO AND ALONG RAY NKONYENI RD, L1025 — PICK
UP AND DROP OFF EN ROUTE — RETURN AND LEFT INTO AND ALONG D2125, TURN LEFT INTO AND ALONG D2125, PROCEED TO P482, PROCEED
INTO AND ALONG D202, TURN RIGHT INTO AND ALONG R620, PROCEED WITH R620 — PICK UP AND DROP OFF ALONG R620 —TURN LEFT INTO AND
ALONG MARINE DR— PICK UP AND DROP OFF EN ROUTE — TURN RIGHT INTO AND ALONG UPLANDS / ERASMUS ST PICK UP AND DROP OFF NEXT
TO PAVILLION / MARGATE POLICE STATION — -PICK UP AND DROP OFF NEXT TO PICK N PAY - TURN LEFT INTO AND ALONG R620 INTO MARGATE
TAXI RANK

RETURN JOURNEY

RETURN TO GAMALAKHE TOWNSHIP GENERALLY ALONG THE FORWARD ROUTE IN REVERSE.

12.23 KZPRERC2743032 - 1.6 GAMALAKHE TO PORT SHEPSTONE

FORWARD JOURNEY

FROM APPROVED TAXI RANK IN GAMALAKHE, MARGATE GAMALAKHE TAXIS PROCEED TO MARGATE USING ANY APPROVED ROUTE TO MARGATE & FROM MARGATE, MARGATE - GAMALAKHE TAXI ASSOCIATION'S TAXIS, PICK UP PASSENGERS FROM MARGATE TOWN USING MARINE DR, TURN RIGHT ONTO UPL&S / ERASMUS RD - PICK UP COMMUTERS OPPOSITE PRICE & PRIDE, SHOPRITE, MARGATE POLICE STATION, PROCEED TO WARTSKI DRIVE - PICK UP & DROP OFF NEXT TO PICK N PAY, - TURN LEFT ONTO ROOSEVELDT ST, TURN RIGHT INTO & ALONG TEDDER/ JELLICOE AVE, TURN LEFT INTO & ALONG ALEX&ER AVE - PICK UP & DROP OFF EN ROUTE - TURN RIGHT INTO & ALONG SEASLOPES / WINGATE AVE, TURN LEFT INTO & ALONG QUARRY RD, PROCEED TO EXT & PICKUP & DROP OFF BEYOND / AT OR NEAR THE TESTING GROUND, RETURN STILL USING QUARRY RD, TURN RIGHT INTO & ALONG WINGATE AVE, TURN LEFT INTO & ALONG ALEX&ER AVE, TURN RIGHT INTO & ALONG JELLICOE / TEDDER AVE TURN RIGHT INTO & ALONG LOUIS BOTHA AVE, TURN RIGHT INTO & ALONG WINGATE AVE, TURN RIGHT INTO & ALONG WARTSKI DR PICK UP & DROP OFF NEXT TO SEASLOPES, MARGATE HOSPITAL, SHOPRITE, PROCEED TO ERASMUS ST, TURN LEFT INTO & ALONG UPL&S RD TURN LEFT INTO & ALONG MARINE DR TURN RIGHT INTO & ALONG R620 - PICK UP & DROP OFF ALONG R620 TURN RIGHT ONTO R102, TURN LEFT INTO & ALONG BAZLEY ST PICK UP & DROP OFF OPPOSITE PRICE UP ALONG REYORD ST, TURN LEFT INTO & ALONG BAZLEY ST PICK UP & DROP OFF OPPOSITE PROTE DESTONE TO DENNIS SHEPSTONE ST - PICK UP & DROP OFF OPPOSITE PORT SHEPSTONE ST / TURN LEFT INTO & ALONG RYDER ST, TURN LEFT INTO & ALONG REYOLD ST, TURN LEFT INTO & SALONG RYDER ST, TURN LEFT INTO & ALONG RYDER ST, TURN LEFT INTO & ALONG RYDER ST, TURN LEFT INTO ESCANDE ST. TURN LEFT INTO & ALONG RYDER ST, TURN LEFT INTO & ALONG RYDER ST, TURN LEFT INTO & ALONG RYDER ST, TURN LEFT INTO & ALONG RYDER ST, TURN LEFT INTO & ALONG RYDER ST, TURN LEFT INTO & ALONG RYDER ST, TURN LEFT INTO & ALONG RYDER ST, TURN LEFT INTO & ALONG RYDER ST, TURN LEFT INTO & ALONG RYDER ST, TURN LEFT INTO & ALONG RYDER ST, TURN LEFT INTO & ALONG RYDER ST, TURN LEFT INTO & ALONG RYDER ST, TURN LE



LGKZNG43-2023-JAN

**REGION: ALL** 

1) Application Number: APP0148868

3) Applicant: PI GAMEDE ID NO. 8607296088085

Association: KLIPRIVER TAXI ASSOCIATION

Existing Licence Holder: NOT APPLICABLE 5)

**ID NO. NOT APPLICABLE** 

Type of application: NEW OPERATING LICENCE 7)

Vehicle Type: MINIBUS 9)

Region: UTHUKELA 11)

2) Gazette Number: LGKZNG43-2023-JAN

4) **Applicant Address:** O BOX 3128 LADYSMITH 3370

**Existing Licence Holder Address:** NOT APPLICABLE 6)

8) Operating Licence Number: NOTAVAILABLE

1 X 15 (SEATED) + 0 (STANDING) 10)

12.1 2202DH2100BF00051106 - EZAKHENI TO LADYSMITH/EMNAMBITHI

FROM APPROVED TAXI RANK AT SECTION E SUPERMARKET, CHIEF LUTHULI STREET TURN RIGHT INTO MOSES MABIDA STREET, TURN LEFT INTO P333 ROAD, TURN RIGHT INTO PIETERS ROAD, TURN LEFT TO HELPMEKAAR ROAD, DANSKRAAL LOAD AND OFFLOAD, PROCEED TO HELPMEKAAR ROAD, TURN LEFT INTO NEWCASTLE ROAD AND TURN LEFT INTO THOMPSON ROAD, ILLING ROAD LOAD AND OFFLOAD, TURN RIGHT INTO ALFRED STREET, TURN LEFT INTO CRAWSHAW ROAD INTO LYELL STREET TURN LEFT INTO LYELL STREET, ALTERNATIVELY, PROCEED ALONG ALFRED STREET TURN LEFT INTO MURCHISON STREET OFFLOAD ALONG MURCHISON AND TURN LEFT INTO KING STEED AND LEFT INTO LYELL STREET AND TURN LIGHT INTO LYELL STREET AND THE ROAD. TURN RIGHT INTO LYELL STREET TAXI RANK.

TURN LEFT INTO D287 ROAD ALONG D287 OFFLOAD AND LOAD, TURN LEFT INTO BEWCASTLE ROAD N11, TURN LEFT INTO DRIEFONTEIN ROAD, TURN LEFT INTO D287 ROAD ALONG D287 OFFLOAD AND LOAD, TURN LEFT OR RIGHT INTO ESIDAKENI BURFORD TAXI RANK.

NB: LOAD AND OFFLOAD AT APPROVED AREAS ONLY.

12.2 2202DH2100BF00051107 - EZAKHENI E SECTION TO PIETERS INDUSTRIAL AREA.

INBOUND.

FROM SECTION E SUPERMARKET, CHIEF LUTHULI STREET TURN LEFT INTO MOSES MABIDA STREET ALONG MOSES MABIDA STREET, ALONG MOSES MADIBA, TURN RIGHT INTO RHOLIHLANHLA ROAD, ALONG RHOLIHLANHLA INTO PIETERS INDUSTRIAL AREA.

OR

FROM SECTION E SUPERMARKET, CHIEF ALBERT LUTHULI STREET, TURN RIGHT INTO MOSES MADIBA STREET, ALONG MOSES MADIBA STREET, TURN LEFT INTO P333 ROAD, ALONG P333 ROAD, INTO PIETERS INDUSTRIAL AREA



LGKZNG43-2023-JAN

**REGION: ALL** 

Application Number: APP0148869

Applicant: FA HLATSHWAYO 3)

ID NO. 8207205729083 Association: KLIPRIVER TAXI ASSOCIATION

Existing Licence Holder: NOT APPLICABLE 5)

**ID NO.** NOT APPLICABLE

Type of application: NEW OPERATING LICENCE 7)

Vehicle Type: MINIBUS 9)

Region: UTHUKELA 11)

2) Gazette Number: LGKZNG43-2023-JAN

4) **Applicant Address:** O BOX 3810 LADYSMITH

Existing Licence Holder Address: NOT APPLICABLE 6)

Operating Licence Number: NOTAVAILABLE 8)

1 X 15 (SEATED) + 0 (STANDING) 10)

2202DJ2100BF00051124 - HOBSLAND TO LADYSMITH / LYELL STREET TAXI RANK. 12.1

FROM APPROVED TAXI RANK D 343 ROAD, ALONG D343 ROAD, LOAD AND OFF LOAD PASSENGERS, ALONG D343 ROAD, EMHLANGANYELWA, TURN OFF, LOAD AND OFF LOAD D343 ROAD NGOJE, TURN OFF, LOAD AND OFF LOAD ALONG D343 ROAD KWA-MANZINI TURN OFF, LOAD AND OFF LOAD ALONG D343 ROAD INTO HYDEPARK ROAD, OFF LOAD ONLY, ALONG HYDE PARK INTO DIAMOND ROAD, ALONG DIAMOND ROADS, OFF LOAD ONLY, ALONG DIAMOND ROAD, TURN LEFT INTO EGERTON ROAD ALONG, TURN RIGHT INTO MURCHISON STREET, TURN LEFT INTO ALEXANDER STREET, ALONG ALEXANDRA STREET TURN RIGHT INTO LYELL STREET AND TURN LEFT INTO APPROVED TAXI RANK IN OK.

FROM LYELL STREET TAXI RANK OPPOSITE OK TURN RIGHT INTO LYELL STREET, ALONG LYELL STREET, INTO CRAWSHAW ROAD, TURN LEFT INTO ALBERT STREET, TURN RIGHT INTO MURCHISON STREET, TURN LEFT INTO EGERTON ROAD, TURN RIGHT INTO DIAMOND ROAD, INTO HYDE PARK ROAD, INTO D343 ROAD, KWA-MANZINI TURN OFF, LOAD AND OFFLOAD ALONG D343 ROAD, TURN OFF NGOJE, LOAD AND OFFLOAD D343, TURN OFF EMHLANGANYELWA SCHOOL, LOAD AND OFF LOAD D343 ROAD INTO APPROVED TAXI RANK AT HOBSLAND.



LGKZNG43-2023-JAN

**REGION: ALL** 

1) Application Number: APP0148870

Applicant: M MDAKANE 3)

ID NO. 7601066193085 Association: KLIPRIVER TAXI ASSOCIATION

Existing Licence Holder: NOT APPLICABLE 5)

**ID NO. NOT APPLICABLE** 

Type of application: NEW OPERATING LICENCE 7)

Vehicle Type: MINIBUS 9)

Region: UTHUKELA 11)

2) Gazette Number: LGKZNG43-2023-JAN

4) **Applicant Address:** O BOX 3938 LADYSMITH 3370

**Existing Licence Holder Address:** NOT APPLICABLE 6)

8) Operating Licence Number: NOTAVAILABLE

1 X 15 (SEATED) + 0 (STANDING) 10)

12.1 2202DH2100BF00051106 - EZAKHENI TO LADYSMITH/EMNAMBITHI

FROM APPROVED TAXI RANK AT SECTION E SUPERMARKET, CHIEF LUTHULI STREET TURN RIGHT INTO MOSES MABIDA STREET, TURN LEFT INTO P333 ROAD, TURN RIGHT INTO PIETERS ROAD, TURN LEFT TO HELPMEKAAR ROAD, DANSKRAAL LOAD AND OFFLOAD, PROCEED TO HELPMEKAAR ROAD, TURN LEFT INTO NEWCASTLE ROAD AND TURN LEFT INTO THOMPSON ROAD, ILLING ROAD LOAD AND OFFLOAD, TURN RIGHT INTO ALFRED STREET, TURN LEFT INTO CRAWSHAW ROAD INTO LYELL STREET TURN LEFT INTO LYELL STREET, ALTERNATIVELY, PROCEED ALONG ALFRED STREET TURN LEFT INTO MURCHISON STREET OFFLOAD ALONG MURCHISON AND TURN LEFT INTO KING STEED AND LEFT INTO LYELL STREET AND TURN LIGHT INTO LYELL STREET AND THE ROAD. TURN RIGHT INTO LYELL STREET TAXI RANK.

TURN LEFT INTO D287 ROAD ALONG D287 OFFLOAD AND LOAD, TURN LEFT INTO BEWCASTLE ROAD N11, TURN LEFT INTO DRIEFONTEIN ROAD, TURN LEFT INTO D287 ROAD ALONG D287 OFFLOAD AND LOAD, TURN LEFT OR RIGHT INTO ESIDAKENI BURFORD TAXI RANK.

NB: LOAD AND OFFLOAD AT APPROVED AREAS ONLY.

12.2 2202DH2100BF00051107 - EZAKHENI E SECTION TO PIETERS INDUSTRIAL AREA.

INBOUND.

FROM SECTION E SUPERMARKET, CHIEF LUTHULI STREET TURN LEFT INTO MOSES MABIDA STREET ALONG MOSES MABIDA STREET, ALONG MOSES MADIBA, TURN RIGHT INTO RHOLIHLANHLA ROAD, ALONG RHOLIHLANHLA INTO PIETERS INDUSTRIAL AREA.

OR

FROM SECTION E SUPERMARKET, CHIEF ALBERT LUTHULI STREET, TURN RIGHT INTO MOSES MADIBA STREET, ALONG MOSES MADIBA STREET, TURN LEFT INTO P333 ROAD, ALONG P333 ROAD, INTO PIETERS INDUSTRIAL AREA



LGKZNG43-2023-JAN

**REGION: ALL** 

1) Application Number: APP0148871

3) Applicant: TV MHLONGO ID NO. 8606245466087

Association: NTUZUMA TAXI ASSOCIATION

5) Existing Licence Holder: 

DIVALICIOUS BOUTIQUE (PTY) LTD

ID NO. 2012/131279/07

7) Type of application: NORMAL TRANSFER

9) Vehicle Type: MINIBUS11) Region: GREATER NORTH

2) Gazette Number: LGKZNG43-2023-JAN

4) Applicant Address: 94 GLEN ANIL STREET DURBAN NORTH

6) Existing Licence Holder Address: 94 GLEN ANIL STREET

94 GLEN ANIL STREET DURBAN NORTH

8) Operating Licence Number: LGKZN1403002365

10) 1 X 15 (SEATED) + 0 (STANDING)

#### 12.1 KZN601NS118055 - NTUZUMA TO DURBAN

FROM NTUZUMA TAXI RANK TO LHOBHE ROAD LEFT TO MBALANE ROAD (PICK UP PASSENGERS), LEFT TO LBHUCE DRIVE PICK AND DROP, RIGHT TO INGCEBO DRIVE PICK AND DROP, RIGHT TO MADAMFANA (PICK AND DROP), RIGHT TO LBHUCE DRIVE (PICK AND DROP), RIGHT TO NDIVAZANA (PICK AND DROP), LEFT TO INGCEBO DRIVE (PICK AND DROP), RIGHT TO NDIVAZANA (PICK AND DROP), LEFT TO INGCEBO DRIVE (PICK UP PASSENGERS), RIGHT TO INTSISHO PASS NTUZUMA POLICE STATION LEFT TO UNNAMED ROAD RIGHT TO LBHUCE (PICK UP PASSENGERS) RIGHT TO XAMU (PICK UP), LEFT TO LHOBHE PICK AND DROP PASSENGERS), LEFT TO ITHENDELE DRIVE (PICK AND DROP) AND TURN BACK TO ENGEN GARAGE WITH ITHENDELE DRIVE (PICK UP PASSENGERS) LEFT TO IVONDWE (PICK AND DROP), RIGHT TO BUHLE BODWA WALK (PICK AND DROP), RETURN WITH BUHLE BODWA WALK (PICK AND DROP) LEFT TO IVONDWE (PICK AND DROP), LEFT TO ITHENDELE DRIVE (PICK AND DROP), LEFT TO BHEKUZULU DRIVE (PICK AND DROP), RETURN AND WHEN REACHING SANDLWANA DRIVE, LEFT TO ITHENDELE DRIVE (PICK AND DROP), PASS NTUZUMA TAXI RANK, LEFT TO KING DINUZULU DRIVE (PICK AND DROP), RETURN TO KING DINUZULU DRIVE (PICK AND DROP), LEFT TO XOLANI NGCOBO WALK (PICK AND DROP) RIGHT TO SIQUBUQUBU ROAD (PICK AND DROP), RIGHT TO LUNNAMED ROAD (PICK AND DROP), RIGHT TO NKATHAZO ROAD (NEW ROAD-PICK AND DROP) TURN RIGHT THEN IMMEDIATE LEFT TO ITHENDELE DRIVE (PICK AND DROP), RIGHT TO LUNNAMED ROAD (PICK AND DROP), RIGHT TO NIVATHAZO ROAD (NEW ROAD-PICK AND DROP) TURN RIGHT THEN IMMEDIATE LEFT TO ITHENDELE DRIVE (PICK UP AND DROP), THEN LEFT TO NTUZUMA ACCESS (NHLUNWANE) PICK AND DROP).

#### ALTERNATIVE ONE

FROM NTUZUMA ACCESS (NHLUNGWANE) TURN RIGHT TO M25, RIGHT TO N2, LEFT TO INANDA ROAD (M21), INTO SEA COW LAKE, RIGHT TO NORTH COAST ROAD AND PROCEED TO CENTENARY ROAD TAXI RANK AND RETURN TO NTUZUMA ON THE SAME ROUTE.

#### ALTERNATIVE TWO:

FROM NTUZUMA ACCESS, TURN RIGHT TO M25, INTO N2, LEFT TO INANDA ROAD (M21) OFF RAMP AND LEFT TO UMNGENI ROAD (M19), AND PROCEED TO CENTENARY ROAD TAXI RANK AND RETURN TO NTUZUMA ON THE SAME ROUTE.

### ALTERNATIVE THREE

FROM NTUZUMA ACCESS TURN RIGHT TO M25, RIGHT TO N2, LEFT TO N3 INTO OLD DUTCH ROAD, INTO ALICE STREET, RIGHT TO SOLDIERS WAY AND PROCCED TO SOLDIERS WAY TAXI RANK AND RETURN TO NTUZUMA ON THE SAME ROUTE.

### ALTERNATIVE FOUR:

FROM NTUZUMA ACCESS (NHLUNGWANE), RIGHT TO M25, RIGHT TO N2, RIGHT TO NORTH COAST ROAD, TO UMNGENI LEFT TO ARGYLE ROAD, RIGHT TO BRICKFIELD, INTO POINT ROAD, RIGHT TO BAY TERRACE, RIGHT TO STANGER STREET, LEFT TO ORDINANCE ROAD, LEFT TO SOLDIERS WAY, RIGHT TO QUEEN STREET, RIGHT TO FIELD STREET AND PROCEED TO SOLDIERS WAY TAXI RANK AND RETURN ON THE SAME ROUTE.

### 12.2 KZN601NS118153 - NTUZUMA TO INDUSTRIAL PARK

FROM NTUZUMA TAXI RANK TO IHOBHE ROAD LEFT TO MBALANE ROAD (PICK UP PASSENGERS), LEFT TO IBHUCE DRIVE PICK AND DROP, RIGHT TO INGCEBO DRIVE PICK AND DROP, RIGHT TO MTHELEKISI (PICK AND DROP), RIGHT TO MADAMFANA (PICK AND DROP), RIGHT TO IBHUCE DRIVE (PICK AND DROP), RIGHT TO INGCEBO DRIVE (PICK UP PASSENGERS), RIGHT TO INTSISHO PASS NTUZUMA POLICE STATION LEFT TO UNNAMED ROAD RIGHT TO IBHUCE (PICK UP PASSENGERS) RIGHT TO XAMU (PICK UP PASSENGERS), LEFT TO IHOBHE PICK AND DROP) AND TURN BACK TO ENGEN GARAGE WITH ITHENDELE DRIVE (PICK AND DROP) AND TURN BACK TO ENGEN GARAGE WITH ITHENDELE DRIVE (PICK UP PASSENGERS), LEFT TO IVONDWE (PICK AND DROP), RIGHT TO BUHLE BODWA WALK (PICK AND DROP), RETURN WITH BUHLE BODWA WALK (PICK AND DROP), LEFT TO IVONDWE (PICK AND DROP), RIGHT TO BUHLE BODWA WALK (PICK AND DROP), LEFT TO BHEKUZULU DRIVE (PICK AND DROP), RIGHT TO SIND BOOP), RIGHT TO UNNAMED ROAD (PICK AND DROP), RIGHT TO NKATHAZO ROAD (PICK AND DROP), RIGHT TO NKATHAZO ROAD (PICK AND DROP), RIGHT TO NKATHAZO ROAD (PICK AND DROP), RIGHT TO NKATHAZO ROAD (PICK AND DROP), RIGHT TO NKATHAZO ROAD (PICK AND DROP), RIGHT TO NKATHAZO ROAD (PICK AND DROP), THEN LEFT TO ITHENDELE DRIVE (PICK AND DROP), RIGHT TO ABERDINE ROAD , PICK AND DROP), RIGHT TO NKATHAZO ROAD (PICK AND DROP), THEN LEFT TO ITHENDELE DRIVE (PICK AND DROP), RIGHT TO ABERDINE ROAD , PICK AND DROP), RIGHT TO NKATHAZO ROAD (NEW ROAD-PICK AND DROP), TURN RIGHT TO M25, TO HUNSLET ROAD AND RIGHT TO ABERDINE ROAD , PICK AND DROP AND RETURN TO NTUZUMA ON THE SAME ROUTE.

### 12.3 KZN601NS118202 - NTUZUMA TO KWAMASHU

FROM NTUZUMA TAXI RANK TO IHOBHE ROAD LEFT TO MBALANE ROAD (PICK UP PASSENGERS), LEFT TO IBHUCE DRIVE PICK AND DROP, RIGHT TO INGCEBO DRIVE PICK AND DROP, RIGHT TO MTHELEKISI (PICK AND DROP), RIGHT TO MADAMFANA (PICK AND DROP), RIGHT TO IBHUCE DRIVE (PICK AND DROP), RIGHT TO INTSISHO PASS NTUZUMA POLICE STATION LEFT TO UNNAMED ROAD RIGHT TO IBHUCE (PICK UP PASSENGERS), RIGHT TO INTSISHO PASS NTUZUMA POLICE STATION LEFT TO UNNAMED ROAD RIGHT TO IBHUCE (PICK UP PASSENGERS), RIGHT TO XAMU (PICK UP), LEFT TO IHOBHE PICK AND DROP) PASSENGERS, LEFT TO ITHENDELE DRIVE (PICK AND DROP) AND TURN BACK TO ENGEN GARAGE WITH ITHENDELE DRIVE (PICK UP PASSENGERS), LEFT TO IVONDWE (PICK AND DROP), RIGHT TO BUHLE BODWA WALK (PICK AND DROP), RETURN WITH BUHLE BODWA WALK (PICK AND DROP) LEFT TO IVONDWE (PICK AND DROP), RIGHT TO BHEKUZULU DRIVE (PICK AND DROP), LEFT TO BHEKUZULU DRIVE (PICK AND DROP), RIGHT TO KING DINUZULU DRIVE (PICK AND DROP), RETURN AND WHEN REACHING SANDLWANA DRIVE, LEFT TO ITHENDELE DRIVE (PICK AND DROP) PASS NTUZUMA TAXI RANK, LEFT TO KING DINUZULU DRIVE (PICK AND DROP), RIGHT TO XOLANI NGCOBO WALK (PICK AND DROP) RIGHT TO SIQUBUQUBU ROAD (PICK AND DROP), RIGHT TO UNNAMED ROAD (PICK AND DROP), RIGHT TO UNNAMED ROAD (PICK AND DROP), RIGHT TO NOKATHAZO ROAD (NEW ROAD-PICK AND DROP), TURN INGHT THEN IMMEDIATE LEFT TO ITHENDELE DRIVE (PICK UP AND DROP), THEN LEFT TO NTUZUMA ACCESS (NHLUNGWANE) PICK AND DROP, INTO ITHENDELE DRIVE (PICK UP AND DROP), RIGHT TO BHEJANE ROAD (NO PICKING UP AND DROPPING OF PASSENGERS) RIGHT TO BHEJANE ROAD (NO PICKING AND DROPPING) LEFT TO LINDA NZAMA ROAD , INTO KWAMASHU TAXI RANK AND RETURN TO NTUZUMA ON THE SAME ROUTE.



LGKZNG43-2023-JAN

**REGION: ALL** 

#### 12.4 KZN601NS118251 - NTUZUMA TO UMHLANGA ROCKS

FROM NTUZUMA TAXI RANK TO IHOBHE ROAD LEFT TO MBALANE ROAD (PICK UP PASSENGERS), LEFT TO IBHUCE DRIVE PICK AND DROP, RIGHT TO INGCEBO DRIVE (PICK AND DROP), RIGHT TO MTHELEKISI (PICK AND DROP), RIGHT TO MADAMFANA (PICK AND DROP), RIGHT TO IBHUCE DRIVE (PICK AND DROP), LEFT TO INGCEBO DRIVE (PICK UP PASSENGERS), RIGHT TO INTSISHO PASS NTUZUMA POLICE STATION LEFT TO UNNAMED ROAD RIGHT TO IBHUCE (PICK UP PASSENGERS) RIGHT TO XAMU (PICK UP PASSENGERS) RIGHT TO INTSISHO PASS NTUZUMA POLICE STATION LEFT TO UNNAMED ROAD RIGHT TO IBHUCE (PICK UP PASSENGERS) RIGHT TO XAMU (PICK UP PASSENGERS) RIGHT TO XAMU (PICK UP PASSENGERS) RIGHT TO XAMU (PICK UP PASSENGERS) RIGHT TO INTSISHO PASS NTUZUMA POLICE STATION LEFT TO IUNNAMED ROAD RIGHT TO BHUCE (PICK AND DROP), RIGHT TO XAMU (PICK UP PASSENGERS) RIGHT TO XAMU (PICK UP PASSENGERS) RIGHT TO XONDWE (PICK AND DROP), RIGHT TO BUBLLE BODWA WALK (PICK AND DROP), LEFT TO IVONDWE (PICK AND DROP), LEFT TO ITHENDELE DRIVE (PICK AND DROP), LEFT TO BHEKUZULU DRIVE (PICK AND DROP), RETURN AND WHEN REACHING SANDLWANA DRIVE, LEFT TO ITHENDELE DRIVE (PICK AND DROP) PASS NTUZUMA TAXI RANK, LEFT TO KING DINUZULU DRIVE (PICK AND DROP), RETURN AND WHEN REACHING SANDLWANA DRIVE, LEFT TO ITHENDELE DRIVE (PICK AND DROP), RETURN TO KING DINUZULU DRIVE (PICK AND DROP), RETURN TO KING DINUZULU DRIVE (PICK AND DROP), RIGHT TO XOLANI NGCOBO WALK (PICK AND DROP) RIGHT TO SIQUBUQUBU ROAD (PICK AND DROP), RIGHT TO UNNAMED ROAD (PICK AND DROP), RIGHT TO NATIFED RIVE (PICK AND DROP), RIGHT TO NATIFED RIVE (PICK AND DROP), RIGHT TO NATIFED RIVE (PICK AND DROP), RIGHT TO NATIFED RIVE (PICK AND DROP), RIGHT TO NATIFED RIVE (PICK AND DROP), RIGHT TO NATIFED RIVE (PICK AND DROP), RIGHT TO NATIFED RIVE (PICK AND DROP), RIGHT TO NATIFED RIVE (PICK AND DROP), RIGHT TO NATIFED RIVE (PICK AND DROP), RIGHT TO NATIFED RIVE (PICK AND DROP), RIGHT TO NATIFED RIVE (PICK AND DROP) RIGHT TO NATIFED RIVE (PICK AND DROP) RIGHT TO NATIFED RIVE (PICK AND DROP) RIGHT TO NATIFED RIVE (PICK AND DROP) RIGHT TO NATIFED RIVE (PICK

#### RETURN 2

FROM UMHLANGA TAXI RANK RIGHT TO CHATWEL , RIGHT TO UMHLANGA ROCKS DRIVE , BECOMES LIGHTHOUSE STREET , LEFT TO M12 , RIGHT TO M41 , INTO N2 , OFF RAMP, RIGHT TO M25.

#### 12.5 KZN601NS118447 - NTUZUMA TO VERULAM.

FROM NTUZUMA TAXI RANK TO IHOBHE ROAD LEFT TO MBALANE ROAD (PICK UP PASSENGERS), LEFT TO IBHUCE DRIVE PICK AND DROP, RIGHT TO INGCEBO DRIVE PICK AND DROP, RIGHT TO MTHELEKISI (PICK AND DROP), RIGHT TO MADAMFANA (PICK AND DROP), RIGHT TO IBHUCE DRIVE (PICK UP PASSENGERS), RIGHT TO INGCEBO DRIVE (PICK ANDDROP), RIGHT TO NDIYAZANA (PICK AND DROP), LEFT TO INGCEBO DRIVE (PICK UP PASSENGERS), RIGHT TO INTISHO PASSENTUZUMA POLICE STATION LEFT TO UNNAMED ROAD RIGHT TO IBHUCE (PICK UP PASSENGERS) RIGHT TO XAMU (PICK UP), LEFT TO IHOBHE PICK AND DROP PASSENGERS), LEFT TO ITHENDELE DRIVE (PICK AND DROP) AND TURN BACK TO ENGEN GARAGE WITH ITHENDELE DRIVE (PICK UP PASSENGERS), LEFT TO IVONDWE (PICK AND DROP), RIGHT TO BUHLE BODWA WALK (PICK AND DROP), RETURN WITH BUHLE BODWA WALK (PICK AND DROP), LEFT TO INONDWE (PICK AND DROP), RIGHT TO BUHLE BODWA WALK (PICK AND DROP), LEFT TO BHEKUZULU DRIVE (PICK AND DROP), RIGHT TO KING DINUZULU DRIVE (PICK AND DROP), RIGHT TO SINAMUVA DRIVE (PICK AND DROP), RETURN TO KING DINUZULU DRIVE (PICK AND DROP), RIGHT TO XOLANI NGCOBO WALK (PICK AND DROP) RIGHT TO SINAMUVA DRIVE (PICK AND DROP), RIGHT TO UNNAMED ROAD (PICK AND DROP), RIGHT TO NKATHAZO ROAD (NEW ROAD-PICK AND DROP), TURN RIGHT THEN IMMEDIATE LEFT TO ITHENDELE DRIVE (PICK UP AND DROP), RIGHT TO DROP), RIGHT TO DROPADE (PICK UP AND DROP), RIGHT TO DROPADE (PICK UP AND DROP), THEN LEFT TO TUZUMA ACCESS (NHLUNGWANE) PICK AND DROP, RIGHT TO M25 OFF RAMP AND TURN TO R102 (MT. EDGE COME) PASS OTTAWA (DROP OFF ONLY), LEFT TO M27 INTO IRELAND STREET TO IRELAND STREET TAXI RANK AND RETURN ON THE SAME ROUTE.

#### KZN601NS118496 - NTUZUMA TO PINETOWN

FROM NTUZUMA TAXI RANK TO IHOBHE ROAD LEFT TO MBALANE ROAD (PICK UP PASSENGERS), LEFT TO IBHUCE DRIVE PICK AND DROP, RIGHT TO INGCEBO DRIVE PICK AND DROP, RIGHT TO MTHELEKISI (PICK AND DROP), RIGHT TO MADAMFANA (PICK AND DROP), RIGHT TO IBHUCE DRIVE (PICK AND DROP), RIGHT TO INGCEBO DRIVE (PICK AND DROP), RIGHT TO NDIYAZANA (PICK AND DROP), LEFT TO INGCEBO DRIVE (PICK UP PASSENGERS), RIGHT TO INTSISHO PASS NTUZUMA POLICE STATION LEFT TO UNNAMED ROAD RIGHT TO IBHUCE (PICK UP PASSENGERS) RIGHT TO XAMU (PICK UP), LEFT TO IHOBHE (PICK AND DROP) PASSENGERS), LEFT TO ITHENDELE DRIVE (PICK AND DROP) AND TURN TO ENGEN GARAGE WITH ITHENDELLE DRIVE (PICK UP PASSENGERS)). LEFT TO IVONDWE (PICK AND DROP), RIGHT TO BUHLE BODWA WALK (PICK AND DROP), RETURN WITH BUHLE BOWWA WALK (PICK AND DROP) LEFT TO IVONDWE (PICK AND DROP) LEFT TO ITHENDELE DRIVE (PICK AND DROP) LEFT TO BHEKUZULU DRIVE (PICK AND DROP), RETURN AND WHEN REACHING SANDLWANA DRIVE, LEFT TO ITHENDELE DRIVE (PICK AND DROP) PASS NTUZUMA TAXI RANK, LEFT TO KING DINUZULU DRIVE (PICK AND DROP), RETURN TO KING DINUZULU DRIVE (PICK AND DROP), RIGHT TO SUNAMUVA DRIVE (PICK AND DROP), RETURN TO KING DINUZULU DRIVE (PICK AND DROP), RIGHT TO SIQUBUQUBU ROAD (PICK AND DROP), RIGHT TO UNNAMED ROAD (PICK AND DROP), RIGHT TO NKATHAZO ROAD (NEW ROAD-PICK AND DROP), TURN RIGHT TO MES, RIGHT TO NEXTHAZO ROAD (NEW ROAD-PICK AND DROP), TURN RIGHT TO MES, RIGHT TO NZ, OFF RAMP TO M19, INTO ST. JOHNS AVENUE RIGHT TO JOSIAH GUMBED ROAD LEFT TO MOODIE STREET, RIGHT TO HILL STREET TAXI RANK AND RETURN ON THE SAME ROUTE.

FROM HILL STREET TAXI RANK , LEFT TO MOODIE STREET, RIGHT TO JOSIAH GUMEDE STREET, LEFT TO BERMS ROAD, RIGHT TO M19, OFF RAMP TO N2, OFF RAMP TO M25 , LEFT TO NTUZUMA ACCESS, PICK AND DROP, RIGHT TO ITHENDELE DRIVE , PICK AND DROP PASS NKATHAZO ROAD, PICK AND DROP AROUND NTUZUMA UNITS UNTLL REACHING NTUZUMA TAXI RANK.

#### 12.7 KZN601NS118104 - NTUZUMA TO CROSSROAD

FROM NTUZUMA TAXI RANK TO LHOBHE ROAD LEFT TO MBALANE ROAD (PICK UP PASSENGERS), LEFT TO IBHUCE DRIVE PICK AND DROP, RIGHT TO INGCEBO DRIVE PICK AND DROP, RIGHT TO MTHELEKISI (PICK AND DROP), RIGHT TO MADAMFANA (PICK AND DROP), RIGHT TO IBHUCE DRIVE (PICK AND DROP), LEFT TO INGCEBO DRIVE (PICK UP PASSENGERS), RIGHT TO NDIVAZANA (PICK AND DROP), LEFT TO INGCEBO DRIVE (PICK UP PASSENGERS), RIGHT TO INTSISHO PASS NTUZUMA POLICE STATION LEFT TO UNNAMED ROAD RIGHT TO IBHUCE (PICK UP PASSENGERS) RIGHT TO XAMU (PICK UP), LEFT TO LHOBHE PICK AND DROP PASSENGERS), LEFT TO ITHENDELE DRIVE(PICK AND DROP), AND TURN BACK TO ENGEN GARAGE WITH ITHENDELE DRIVE (PICK UP PASSENGERS) LEFT TO IVONDWE (PICK AND DROP), RIGHT TO BUHLE BODWA WALK (PICK AND DROP), LEFT TO IVONDWE (PICK AND DROP), LEFT TO ITHENDELE DRIVE (PICK AND DROP) PASS NTUZUMA TAXI RANK, LEFT TO KING DINUZULU DRIVE (PICK AND DROP), AND TURN TO SINAMUVA DRIVE (PICK AND DROP), RETURN TO KING DINUZULU DRIVE (PICK AND DROP), LEFT TO ISONALK (PICK AND DROP), AND TURN TO SINAMUVA DRIVE (PICK AND DROP), RETURN TO KING DINUZULU DRIVE (PICK AND DROP), LEFT TO XOLLANI NGCOBO WALK (PICK AND DROP) RIGHT TO SIQUBIQUBIUS ROAD (PICK AND DROP), RIGHT TO NINAMED ROAD (PICK AND DROP), RIGHT TO NINAMED ROAD (PICK AND DROP), RIGHT TO NINAMED ROAD (PICK AND DROP), RIGHT TO NINAMED ROAD (PICK AND DROP), THEN LEFT TO ITHENDELE DRIVE (PICK AND DROP) CRICK AND DROP), RIGHT TO NINAMED ROAD (PICK AND DROP), RIGHT TO NINAMED ROAD (PICK AND DROP), THEN LEFT TO ITHENDELE DRIVE (PICK UP AND DROP), THEN LEFT TO NTUZUMA (NILUNGWANE) PICK AND DROP), RIGHT TO NEXAMPO OF PASSENGERS RIGHT TO MALANDELA ROAD INTO CROSSROAD TAXI RANK AND RETURN ON THE SAME ROUTE. RIGHT TO MALANDELA ROAD INTO CROSSROAD TAXI RANK AND RETURN ON THE SAME ROUTE



LGKZNG43-2023-JAN

**REGION: ALL** 

1) Application Number: APP0148873

Applicant: MJ GAMEDE 3)

ID NO. 8303036785087 Association: KLIPRIVER TAXI ASSOCIATION

Existing Licence Holder: NOT APPLICABLE 5)

**ID NO. NOT APPLICABLE** 

Type of application: NEW OPERATING LICENCE 7)

Vehicle Type: MINIBUS 9)

Region: UTHUKELA 11)

2) Gazette Number: LGKZNG43-2023-JAN

4) **Applicant Address:** O BOX 2372 LADYSMITH 3370

**Existing Licence Holder Address:** NOT APPLICABLE 6)

8) Operating Licence Number: NOTAVAILABLE

1 X 15 (SEATED) + 0 (STANDING) 10)

12.1 2202DH2100BF00051106 - EZAKHENI TO LADYSMITH/EMNAMBITHI

FROM APPROVED TAXI RANK AT SECTION E SUPERMARKET, CHIEF LUTHULI STREET TURN RIGHT INTO MOSES MABIDA STREET, TURN LEFT INTO P333 ROAD, TURN RIGHT INTO PIETERS ROAD, TURN LEFT TO HELPMEKAAR ROAD, DANSKRAAL LOAD AND OFFLOAD, PROCEED TO HELPMEKAAR ROAD, TURN LEFT INTO NEWCASTLE ROAD AND TURN LEFT INTO THOMPSON ROAD, ILLING ROAD LOAD AND OFFLOAD, TURN RIGHT INTO ALFRED STREET, TURN LEFT INTO CRAWSHAW ROAD INTO LYELL STREET TURN LEFT INTO LYELL STREET, ALTERNATIVELY, PROCEED ALONG ALFRED STREET TURN LEFT INTO MURCHISON STREET OFFLOAD ALONG MURCHISON AND TURN LEFT INTO KING STEED AND LEFT INTO LYELL STREET AND TURN LIGHT INTO LYELL STREET AND THE ROAD. TURN RIGHT INTO LYELL STREET TAXI RANK.

TURN LEFT INTO D287 ROAD ALONG D287 OFFLOAD AND LOAD, TURN LEFT INTO BEWCASTLE ROAD N11, TURN LEFT INTO DRIEFONTEIN ROAD, TURN LEFT INTO D287 ROAD ALONG D287 OFFLOAD AND LOAD, TURN LEFT OR RIGHT INTO ESIDAKENI BURFORD TAXI RANK.

NB: LOAD AND OFFLOAD AT APPROVED AREAS ONLY.

12.2 2202DH2100BF00051107 - EZAKHENI E SECTION TO PIETERS INDUSTRIAL AREA.

INBOUND.

FROM SECTION E SUPERMARKET, CHIEF LUTHULI STREET TURN LEFT INTO MOSES MABIDA STREET ALONG MOSES MABIDA STREET, ALONG MOSES MADIBA, TURN RIGHT INTO RHOLIHLANHLA ROAD, ALONG RHOLIHLANHLA INTO PIETERS INDUSTRIAL AREA.

OR

FROM SECTION E SUPERMARKET, CHIEF ALBERT LUTHULI STREET, TURN RIGHT INTO MOSES MADIBA STREET, ALONG MOSES MADIBA STREET, TURN LEFT INTO P333 ROAD, ALONG P333 ROAD, INTO PIETERS INDUSTRIAL AREA



LGKZNG43-2023-JAN

**REGION: ALL** 

**Application Number:** APP0148876

Applicant: LB SITHOLE 3)

ID NO. 7702285550087 Association: KLIPRIVER TAXI ASSOCIATION

**Existing Licence Holder:** NOT APPLICABLE **ID NO.** NOT APPLICABLE 5)

Type of application: NEW OPERATING LICENCE 7)

Vehicle Type: MINIBUS 9)

Region: UTHUKELA 11)

2) Gazette Number: LGKZNG43-2023-JAN

Applicant Address: 4) 13716 AREA J STEADVILLE

Existing Licence Holder Address: NOT APPLICABLE 6)

Operating Licence Number: NOTAVAILABLE 8)

1 X 15 (SEATED) + 0 (STANDING) 10)

2202DI2202DH00051075 - STEADVILLE TO LADYSMITH / LYELL STREET TAXI RANK 12.1

FROM STEADVILLE TAXI RANK AT MADIBA STREET, JOIN CEMETRY ROAD, TURN LEFT TO ILIING ROAD, OFF AND LOAD PASSENGERS, TURN RIGHT TO ALFRED STREET, TURN LEFT TO CRAWSHAW ROAD, JOIN LYELL STREET, TURN LEFT TO LYELL STREET TAXI RANK.

OUTBOUND.

FROM LYELL STREET TAXI RANK, TURN LEFT TO QUEEN STREET, TURN RIGHT TO LYELL STREET, JOIN CRAWSHAW ROAD, TURN RIGHT TO ALFRED STREET, TURN LEFT TO ILLING ROAD, OFF LOAD AND LOAD PASSENGERS, TURN RIGHT TO CEMETERY ROAD, JOIN MADIBA ROAD AT STEADVILLE TAXI RANK.

12.2 2202DI2202DH00051076 - STEADVILLE TO PIETERS INDUSTRIAL AREA.

FROM STEADVILLE TAXI RANK, JOIN MADIBA ROAD, TURN LEFT TO TSAKANE ROAD, TURN RIGHT TO PIETERS ROAD, AND PROCEED TO PIETERS INDUSTRIAL AREA, RETURN USING THE SAME ROUTE



LGKZNG43-2023-JAN

**REGION: ALL** 

Application Number: APP0148877

3) Applicant: TV MHLONGO ID NO. 8606245466087

Association: NTUZUMA TAXI ASSOCIATION

Existing Licence Holder: 

DIVALICIOUS BOUTIQUE (PTY) LTD 5)

ID NO. 2012/131279/07

Type of application: NORMAL TRANSFER 7)

9) Vehicle Type: MINIBUS Region: GREATER NORTH 11)

Gazette Number: LGKZNG43-2023-JAN 2)

4) Applicant Address: 4 GLEN ANIL STREET DURBAN NORTH

Existing Licence Holder Address: 94 GLEN ANIL STREET 6)

**DURBAN NORTH** 

8) Operating Licence Number: LGKZN1403002366

10) 1 X 15 (SEATED) + 0 (STANDING)

12.1 2206MY2206U200049297 - NTUZUMA TO VERULAM

> FROM THE STARTING POINT (ITHENDELE DRIVE TAXI RANK) NEAR KWANOZAZA SHOPPING CENTRE ALONG ANY OF THE INNER CIRCLE ROUTES WITHIN NTUZUMA TOWNSHIP ALONG ITHENDELE DRIVE LEFT INTO NTUZUMA ACCESS ROAD RIGHT INTO KWAMASHU HIGHWAY (M25) ALONG THE M25 LEFT INTO R102 PASS WHITE HOUSE SHOPPING CENTRE ALONG R102 RIGHT INTO WICK STREET LEFT INTO IRELAND STREET AND PROCEED TO AN APPROVED TAXI RANK ON IRELAND STREET.

ALTERNATIVE ROUTE

ALONG THE SAME ROUTE ABOVE INTO NTUZUMA ACCESS ROAD INTO INDUSTRIAL PARK ROAD LEFT INTO PHOENIX HIGHWAY LEFT INTO R102 AND PROCEED TO VERULAM AS PER THE ABOVE ROUTE

RESTRICTION: NO PICKING UP OF PASSENGERS ON PHOENIX HIGHWAY.

12.2 KZN601NS118153 - NTUZUMA TO INDUSTRIAL PARK

FROM NTUZUMA TAXI RANK TO IHOBHE ROAD LEFT TO MBALANE ROAD (PICK UP PASSENGERS), LEFT TO IBHUCE DRIVE PICK AND DROP, RIGHT TO INGCEBO DRIVE PICK AND DROP, RIGHT TO MTHELEKISI (PICK AND DROP), RIGHT TO MADAMFANA (PICK AND DROP), RIGHT TO IBHUCE DRIVE (PICK UP PASSENGERS), RIGHT TO INTSISHO PASS NTUZUMA POLICE STATION LEFT TO UNNAMED ROAD RIGHT TO IBHUCE (PICK UP PASSENGERS) RIGHT TO XAMU (PICK UP ), LEFT TO IHOBHE PICK AND DROP) ASSENGERS), LEFT TO ITHENDELE DRIVE (PICK AND DROP) AND TURN BACK TO ENGE AGRAGE WITH ITHENDELE DRIVE (PICK UP PASSENGERS), LEFT TO IVONDWE (PICK AND DROP), RIGHT TO BUHLE BODWA WALK (PICK AND DROP), RETURN WITH BUHLE BODWA WALK (PICK AND DROP), LEFT TO IVONDWE (PICK AND DROP), RIGHT TO BUHLE BODWA WALK (PICK AND DROP), LEFT TO BHEKUZULU DRIVE (PICK AND DROP), RIGHT TO KING DINUZULU DRIVE (PICK AND DROP), RIGHT TO THENDELE DRIVE (PICK AND DROP) LEFT TO BHEKUZULU AND LEFT TO ITHENDELE DRIVE (PICK AND DROP), PASS NTUZUMA TAXI RANK, LEFT TO KING DINUZULU DRIVE (PICK AND DROP), AND TURN TO SINAMUVA DRIVE (PICK AND DROP), RETURN TO KING DINUZULU DRIVE (PICK AND DROP), RIGHT TO VNOAMED ROAD (PICK AND DROP), RIGHT TO NKATHAZO ROAD (NEW ROAD-PICK AND DROP), TURN RIGHT TO NKATHAZO ROAD (NEW ROAD-PICK AND DROP), TURN RIGHT TO NKATHAZO ROAD (NEW ROAD-PICK AND DROP), TURN RIGHT TO M25, TO HUNSLET ROAD AND RIGHT TO ABERDINE ROAD , PICK AND DROP), THEN LEFT TO NTUZUMA ACCESS (NHLUNGWANE) PICK AND DROP, RIGHT TO M25, TO HUNSLET ROAD AND RIGHT TO ABERDINE ROAD , PICK AND DROP AND RETURN TO NTUZUMA ON THE SAME ROUTE.

12.3 KZN601NS118202 - NTUZUMA TO KWAMASHU

FROM NTUZUMA TAXI RANK TO IHOBHE ROAD LEFT TO MBALANE ROAD (PICK UP PASSENGERS), LEFT TO IBHUCE DRIVE PICK AND DROP, RIGHT TO INGCEBO DRIVE PICK AND DROP, RIGHT TO MTHELEKISI (PICK AND DROP), RIGHT TO MADAMFANA (PICK AND DROP), RIGHT TO IBHUCE DRIVE (PICK AND DROP), RIGHT TO INGCEBO DRIVE (PICK UP PASSENGERS), RIGHT TO INTSISHO PASS NTUZUMA POLICE STATION LEFT TO UNNAMED ROAD RIGHT TO IBHUCE (PICK UP PASSENGERS) RIGHT TO XAMU (PICK UP), LEFT TO IHOBHE PICK AND DROP) AND TURN BACK TO ENGENGERS (RIGHT TO LIND HOBPE PICK AND DROP) AND TURN BACK TO ENGENGERS). LEFT TO ITHENDELE DRIVE (PICK AND DROP) AND TURN BACK TO SENGERS (WITH ITHENDELE DRIVE (PICK AND DROP)). LEFT TO IVONDWE (PICK AND DROP), RIGHT TO BUHLE BODWA WALK (PICK AND DROP), RETURN WITH BUHLE BODWA WALK (PICK AND DROP) LEFT TO IVONDWE (PICK AND DROP), RIGHT TO BHEKUZULU DRIVE (PICK AND DROP), RIGHT TO KING DINUZULU DRIVE (PICK AND DROP), RETURN AND WHEN REACHING SANDLWANA DRIVE, LEFT TO ITHENDELE DRIVE (PICK AND DROP), RETURN TO KING DINUZULU DRIVE (PICK AND DROP), RETURN TO KING DINUZULU DRIVE (PICK AND DROP), RETURN TO KING DINUZULU DRIVE (PICK AND DROP), RIGHT TO SICH DROP), RIGHT TO SICH DROP), RIGHT TO SICH DROP (PICK AND DROP), RIGHT TO SICH DROP), RIGHT TO SICH DROP (PICK AND DROP), RIGHT TO SICH DRIVE (PICK AND DROP), RIGHT TO SICH DRIVE (PICK AND DROP), RIGHT TO SICH DRIVE (PICK AND DROP), RIGHT TO SICH DRIVE (PICK AND DROP), RIGHT TO SICH DRIVE (PICK AND DROP), RIGHT TO SICH DRIVE (PICK AND DROP), RIGHT TO SICH DRIVE (PICK AND DROP), RIGHT TO SICH DRIVE (PICK AND DROP), RIGHT TO SICH DRIVE (PICK AND DROP), RIGHT TO SICH DRIVE (PICK AND DROP), RIGHT TO SICH DRIVE (PICK AND DROP), RIGHT TO SICH DRIVE (PICK AND DROP), RIGHT TO SICH DRIVE (PICK AND DROP), RIGHT TO SICH DRIVE (PICK AND DROP), RIGH TO SICH DRIVE (PICK AND DROP), RIGH TO SICH DRIVE (PICK AND DROP), RIGH TO SICH DRIVE (PICK AND DROP), THEN LEFT TO SICH DRIVE (PICK AND DROP), RIGHT TO SICH DRIVE (PICK AND DROP), THEN LEFT TO SICH DRIVE (PICK AND DROP) (PICK AND DROP), THEN LEFT TO SIC AND RETURN TO NTUZUMA ON THE SAME ROUTE

KZN601NS118251 - NTUZUMA TO UMHLANGA ROCKS 12.4

FROM NTUZUMA TAXI RANK TO IHOBHE ROAD LEFT TO MBALANE ROAD (PICK UP PASSENGERS), LEFT TO IBHUCE DRIVE PICK AND DROP, RIGHT TO INGCEBO DRIVE PICK AND DROP, RIGHT TO MTHELEKISI (PICK AND DROP), RIGHT TO MADAMFANA (PICK AND DROP), RIGHT TO IBHUCE DRIVE (PICK AND DROP), LEFT TO INGCEBO DRIVE (PICK UP PASSENGERS), RIGHT TO INTSISHO PASS NTUZUMA POLICE STATION LEFT TO UNNAMED ROAD RIGHT TO IBHUCE (PICK UP PASSENGERS) RIGHT TO XAMU (PICK UP PASSENGERS) RIGHT TO INTSISHO PASS NTUZUMA POLICE STATION LEFT TO UNNAMED ROAD RIGHT TO IBHUCE (PICK UP PASSENGERS) RIGHT TO XAMU (PICK UP PASSENGERS) RIGHT TO XAMU (PICK UP PASSENGERS) RIGHT TO XAMU (PICK UP PASSENGERS) RIGHT TO XAMU (PICK UP PASSENGERS) RIGHT TO IVONDWE (PICK AND DROP), RIGHT TO BUHLE BODWA WALK (PICK AND DROP), RETURN WITH BUHLE BODWA WALK (PICK AND DROP) LEFT TO IVONDWE (PICK AND DROP), LEFT TO ITHENDELE DRIVE (PICK AND DROP) PASS NTUZUMA TAXI RANK, LEFT TO KING DINUZULU DRIVE (PICK AND DROP), RETURN AND WHEN REACHING SANDLWANA DRIVE, LEFT TO ITHENDELE DRIVE (PICK AND DROP) PASS NTUZUMA TAXI RANK, LEFT TO KING DINUZULU DRIVE (PICK AND DROP), AND TURN BACK TO SINAMUVA DRIVE (PICK AND DROP), RETURN TO KING DINUZULU DRIVE (PICK AND DROP), RIGHT TO WALK (PICK AND DROP) RIGHT TO SIQUBUQUBU ROAD (PICK AND DROP), RIGHT TO UNNAMED ROAD (PICK AND DROP), RIGHT TO NOMAMED ROAD (PICK AND DROP), RIGHT TO NOMAMED ROAD (PICK AND DROP), RIGHT TO NOMAMED ROAD (PICK AND DROP), THEN LEFT TO NOMAMED ROAD (PICK AND DROP), THEN LEFT TO NOMAMED ROAD (PICK AND DROP), THEN LEFT TO NOMAMED ROAD (PICK AND DROP), THEN LEFT TO NOMAMED ROAD (PICK AND DROP) RIGHT TO MALL RIGHT WITH MALL AND OFF RAMP TO M12, LEFT TO WHAL RIGHT WITH MALL AND OFF RAMP TO M12, LEFT TO NOMAL RIGHT WITH MALL AND OFF RAMP TO M12, LEFT TO NOMAL RIGHT WITH MALL AND OFF RAMP TO NOMAGER WAY INTO UMHLANGA TAXI RANK AND RETURN TO NOTUZUMA ON THE SAME ROUTE.

FROM UMHLANGA TAXI RANK RIGHT TO CHATWEL, RIGHT TO UMHLANGA ROCKS DRIVE, BECOMES LIGHTHOUSE STREET, LEFT TO M12, RIGHT TO M41, INTO N2, OFF RAMP, RIGHT TO M25.



LGKZNG43-2023-JAN

**REGION: ALL** 

#### 12.5 KZN601NS118447 - NTUZUMA TO VERULAM.

FROM NTUZUMA TAXI RANK TO IHOBHE ROAD LEFT TO MBALANE ROAD (PICK UP PASSENGERS), LEFT TO IBHUCE DRIVE PICK AND DROP, RIGHT TO INIGCEBO DRIVE PICK AND DROP, RIGHT TO MTHELEKISI (PICK AND DROP), RIGHT TO MADAMFANA (PICK AND DROP), RIGHT TO IBHUCE DRIVE (PICK AND DROP), RIGHT TO INIGCEBO DRIVE (PICK UP PASSENGERS), RIGHT TO INIGCEBO DRIVE (PICK AND DROP), LEFT TO INGCEBO DRIVE (PICK UP PASSENGERS), RIGHT TO INIGCEBO DRIVE (PICK AND DROP), LEFT TO INIGCEBO DRIVE (PICK UP PASSENGERS), RIGHT TO XAMU (PICK UP PASSENGERS), RIGHT TO INIGCEBO DRIVE (PICK UP PASSENGERS), RIGHT TO XAMU (PICK UP PICK AND DROP) AND TURN BACK TO ENGEN GARAGE WITH ITHENDELE DRIVE (PICK AND DROP) AND TURN BACK TO ENGEN GARAGE WITH ITHENDELE DRIVE (PICK AND DROP) RETURN WITH BUHLE BODWA WALK (PICK AND DROP), LEFT TO IVONDWE (PICK AND DROP), RIGHT TO BUHLE BODWA WALK (PICK AND DROP), LEFT TO IVONDWE (PICK AND DROP), RIGHT TO BHEKUZULU DRIVE (PICK AND DROP), RIGHT TO KING DINUZULU DRIVE (PICK AND DROP), RIGHT TO KING DINUZULU DRIVE (PICK AND DROP), RIGHT TO XOLANI DROP) AND TURN TO SINAMUVA DRIVE (PICK AND DROP), RIGHT TO UNNAMED ROAD (PICK AND DROP), RIGHT TO NKATHAZO ROAD (NEW ROAD-PICK AND DROP), RIGHT TO BICK AND DROP), RIGHT TO NKATHAZO ROAD (NEW ROAD-PICK AND DROP), RIGHT TO MENDELE DRIVE (PICK AND DROP), RIGHT TO DINVAMED ROAD (PICK AND DROP), THEN LEFT TO NTUZUMA ACCESS (NHLUNGWANE) PICK AND DROP, RIGHT TO M25 OFF RAMP AND TURN TO R102 (MT. EDGE COME) PASS OTTAWA (DROP OFF ONLY), LEFT TO M27 INTO IRELAND STREET TO IRELAND STREET TAXI RANK AND RETURN ON THE SAME ROUTE.

#### KZN601NS118496 - NTUZUMA TO PINETOWN 12.6

FROM NTUZUMA TAXI RANK TO IHOBHE ROAD LEFT TO MBALANE ROAD (PICK UP PASSENGERS), LEFT TO IBHUCE DRIVE PICK AND DROP, RIGHT TO INGCEBO DRIVE PICK AND DROP, RIGHT TO MTHELEKISI (PICK AND DROP), RIGHT TO MADAMFANA (PICK AND DROP), RIGHT TO IBHUCE DRIVE (PICK AND DROP), RIGHT TO INTSISHO PASS NTUZUMA POLICE STATION LEFT TO UNNAMED ROAD RIGHT TO IBHUCE (PICK UP PASSENGERS) RIGHT TO XAMU (PICK UP), LEFT TO IHOBHE (PICK AND DROP) PASSENGERS), LEFT TO ITHENDELE DRIVE (PICK AND DROP) AND TURN TO ENGEN GARAGE WITH ITHENDELE DRIVE (PICK UP PASSENGERS)). LEFT TO IVONDWE (PICK AND DROP), RETURN WITH BUHLE BODWA WALK (PICK AND DROP) LEFT TO IVONDWE (PICK AND DROP), RETURN WITH BUHLE BODWA WALK (PICK AND DROP)). RETURN WITH BUHLE BODWA WALK (PICK AND DROP), RETURN WITH BUHLE BODWA WALK (PICK AND DROP), RETURN WITH BUHLE BODWA WALK (PICK AND DROP), RETURN WITH BUHLE BODWA WALK (PICK AND DROP), RETURN AND WHEN REACHING SANDLWANA DRIVE, LEFT TO ITHENDELE DRIVE (PICK AND DROP) PASS NTUZUMA TAXI RANK, LEFT TO KING DINUZULU DRIVE (PICK AND DROP), RETURN AND WHEN REACHING SANDLWANA DRIVE, LEFT TO ITHENDELE DRIVE (PICK AND DROP) PASS NTUZUMA TAXI RANK, LEFT TO KING DINUZULU DRIVE (PICK AND DROP), RETURN TO KING DINUZULU DRIVE (PICK AND DROP), RIGHT TO WASTHAZO ROAD (PICK AND DROP), RIGHT TO NASTHAZO ROAD (PICK AND DROP), RIGHT TO NASTHAZO ROAD (NEW ROAD-PICK AND DROP), TURN RIGHT TO MED INTO TO ITHENDELE DRIVE (PICK UP AND DROP), THEN LEFT TO NTUZUMA ACCESS (NHLUNGWANE) PICK AND DROP, RIGHT TO M2S, RIGHT TO N2, OFF RAMP TO M19, INTO ST. JOHNS AVENUE RIGHT TO JOSIAH GUMEDE ROAD LEFT TO MOODIE STREET, RIGHT TO HILL STREET, INTO HILL STREET TAXI RANK AND RETURN ON THE SAME ROUTE.

FROM HILL STREET TAXI RANK , LEFT TO MOODIE STREET, RIGHT TO JOSIAH GUMEDE STREET, LEFT TO BERMS ROAD, RIGHT TO M19, OFF RAMP TO N2, OFF RAMP TO M25 , LEFT TO NTUZUMA ACCESS, PICK AND DROP, RIGHT TO ITHENDELE DRIVE , PICK AND DROP PASS NKATHAZO ROAD, PICK AND DROP AROUND NTUZUMA UNITS UNTLL REACHING NTUZUMA TAXI RANK.

#### KZN601NS118104 - NTUZUMA TO CROSSROAD

FROM NTUZUMA TAXI RANK TO LHOBHE ROAD LEFT TO MBALANE ROAD (PICK UP PASSENGERS), LEFT TO IBHUCE DRIVE PICK AND DROP, RIGHT TO INGCEBO DRIVE PICK AND DROP, RIGHT TO MTHELEKISI (PICK AND DROP), RIGHT TO MADAMFANA (PICK AND DROP), RIGHT TO IBHUCE DRIVE (PICK AND DROP), LEFT TO INGCEBO DRIVE (PICK UP PASSENGERS), RIGHT TO INTSISHO PASS NTUZUMA POLICE STATION LEFT TO UNNAMED ROAD RIGHT TO IBHUCE (PICK UP PASSENGERS) RIGHT TO XAMU (PICK UP ), LEFT TO LHOBHE PICK AND DROP PASSENGERS), LEFT TO ITHENDELE DRIVE(PICK AND DROP), AND TURN BACK TO ENGEN GARAGE WITH ITHENDELE DRIVE (PICK UP PASSENGERS) LEFT TO IVONDWE (PICK AND DROP), RIGHT TO BUHLE BODWA WALK (PICK AND DROP), RETURN WITH BUHLE BODWA WALK (PICK AND DROP) LEFT TO IVONDWE (PICK AND DROP) LEFT TO ITHENDELE DRIVE (PICK AND DROP) PASS NTUZUMA TAXI RANK, LEFT TO KING DINUZULU DRIVE (PICK AND DROP), AND TURN TO SINAMUVA DRIVE (PICK AND DROP), RETURN TO KING DINUZULU DRIVE (PICK AND DROP), LEFT TO ISONALK (PICK AND DROP), AND TURN TO SINAMUVA DRIVE (PICK AND DROP), RETURN TO KING DINUZULU DRIVE (PICK AND DROP), LEFT TO SONALK (PICK AND DROP), AND TURN TO SINAMUVA DRIVE (PICK AND DROP), RIGHT TO NONAMED ROAD (PICK AND DROP), LEFT TO SONALK (PICK AND DROP) RIGHT TO SIQUBIQUBIUS ROAD (PICK AND DROP), RIGHT TO UNNAMED ROAD (PICK AND DROP), RIGHT TO NONAMED ROAD (PICK AND DROP), THEN LEFT TO ITHENDELE DRIVE (PICK AND DROP) CRICK AND DROP), RIGHT TO NONAMED ROAD (PICK AND DROP), THEN LEFT TO NONAMED ROAD (PICK AND DROP), THEN LEFT TO ITHENDELE DRIVE (PICK UP AND DROP), THEN LEFT TO NONAMED ROAD (PICK AND DROP), THEN LEFT TO NONAMED ROAD (PICK AND DROP), THEN LEFT TO NOTAMEN ROAD (PICK AND DROP), THEN LEFT TO NOTAMEN ROAD (PICK AND DROP), RIGHT TO NOTAMED ROAD (PICK AND DROP), THEN LEFT TO NOTAME ROAD (PICK AND DROP), THEN LEFT TO NOTAME ROAD (PICK AND DROP), THEN LEFT TO NOTAME ROAD (PICK AND DROP), THEN LEFT TO NOTAME ROAD (PICK AND DROP), THEN LEFT TO NOTAME ROAD (PICK AND DROP), THEN LEFT TO NOTAME ROAD (PICK AND DROP), THEN LEFT TO NOTAME ROAD (PICK AND DROP). RIGHT TO MALANDELA ROAD INTO CROSSROAD TAXI RANK AND RETURN ON THE SAME ROUTE



LGKZNG43-2023-JAN

**REGION: ALL** 

) Application Number: APP0148879

3) Applicant: PB THUNGO ID NO. 8211080384089

ID NO. 8211080384089 Association: KLIPRIVER TAXI ASSOCIATION

5) Existing Licence Holder: NOT APPLICABLE

**ID NO.** NOT APPLICABLE

7) Type of application: NEW OPERATING LICENCE

9) Vehicle Type: MINIBUS

11) Region: UTHUKELA

2) Gazette Number: LGKZNG43-2023-JAN

4) Applicant Address: P.O BOX 3296 LADYSMITH

6) Existing Licence Holder Address: NOT APPLICABLE

8) Operating Licence Number: NOTAVAILABLE

10) 1 X 15 (SEATED) + 0 (STANDING)

12.1 2202DH2202DH00052785 - ST.CHADS TO LADYSMITH/LYELL STREET TAXI RANK

INBOUND

FROM ST CHADS BUS TERMINUS, ALONG ST. CHADS ROAD TURN LEFT INTO HELPMEKAAR ROAD TO DANSKRAAL LOAD AND OFFLOAD ALONG HELPMEKAAR ROAD TURN LEFT INTO NEWCASTLE ROAD ALONG NEWCASTLE ROAD TURN LEFT INTO THOMPSON ROAD, ALONG THOMPSON ROAD INTO ILLING ROAD LOAD AND OFFLOAD, ALONG ILLING ROAD TURN RIGHT INTO ALFRED STREET ALONG ALFRED STREET TURN LEFT INTO CRAWSHAW ROAD INTO LYELL STREET ALONG LYELL STREET TURN LEFT INTO LYELL STREET TAXI RANK.

OUTBOUND:

FROM LYELL STREET TAXI RANK, TURN LEFT INTO QUEEN STREET ALONG QUEEN STREET TURN RIGHT INTO LYELL STREET, ALONG LYELL STREET INTO CRAWSHAW ROAD INTO NEWCASTLE ROAD, ALONG NEWCASTLE ROAD TURN RIGHT INTO HELPMEKAAR ROAD ALONG HELPMEKAAR ROAD TURN RIGHT INTO ST.CHADS ROAD OFFLOAD AND LOAD INTO ST.CHADS BUS TERMINUS.



LGKZNG43-2023-JAN

**REGION: ALL** 

1) Application Number: APP0148888

Applicant: SW GAMEDE 3) ID NO. 6609085489088

Association: KLIPRIVER TAXI ASSOCIATION

Existing Licence Holder: NOT APPLICABLE 5)

**ID NO.** NOT APPLICABLE

Type of application: NEW OPERATING LICENCE 7)

Vehicle Type: MINIBUS 9)

Region: UTHUKELA 11)

2) Gazette Number: LGKZNG43-2023-JAN

4) **Applicant Address:** O BOX 2002 LADYSMITH

Existing Licence Holder Address: NOT APPLICABLE 6)

Operating Licence Number: NOTAVAILABLE 8)

1 X 15 (SEATED) + 0 (STANDING) 10)

12.1

2202DH2202DH00053442 - EZAKHENI TO LADYSMITH/LYELL STREET TAXI RANK ROUTE ONE A INBOUND: FROM EZAKHENI TAXI RANK AT SHAKA STREET,ALONG SHAKA STREET TURN INTO P325 LOAD AND OFFLOAD,ALONG P325 TURN LEFT INTO HELPMEKAAR ROAD LOAD AND OFFLOAD INTO DANSKRAAL LOAD AND OFFLOAD,ALONG HELPMEKAAR ROAD TURN LEFT INTO NEWCASTLE ROAD, TURN LEFT INTO THOMPSON ROAD INTO ILLING ROAD LOAD AND OFFLOAD ALONG ILLING ROAD TURN RIGHT INTO ALFRED STREET TURN LEFT INTO CRAWSHAW ROAD INTO LYEEL STREET, TURNRIGHT INTO LYELL STREET TAXI RANK. OR PROCEED ALONG ALFRED STREET, TURN LEFT INTO MURCHISON STREET OFFLOAD ALONG MURCHISON TURN LEFT INTO KING STREET TURN LEFT INTO LYELL STREET AND TURN RIGHT INTO LYELL STREET TAXI RANK.

B. OUTBOUND: FROM LYELL STREET TAXI RANK TURN LEFT INTO QUEEN STREET, TURN RIGHT INTO LYELL STREET ALONG LYEEL STREET INTO CRASHSHAW ROAD ALONG CRAWSHAW ROAD INTO NEWCASTLE ROAD ALONG NEWCASTLE ROAD TURN RIGHT INTO HELPMEKAAR ROAD ALONG HELPMEKAAR ROAD TURN RIGHT INTO P323 ROAD ALONG P325 ROAD TURN RIGHT INTO SHAKA STREET IN EZAKHENI TAXI RANK

A. INBOUND: FROM EZAKHENI D SECTION BUS TERMINUS STIMELA ROAD ALONG STIMELA ROAD TURN LEFT INTO P333 TURN LEFT INTO EZAKHENI INDUSTRIAL AREA(PIETERS).

B. OUTBOUND: USE THE SAME ROUTE AS PER FORWARD ROUTE.



12.13

# **GAZETTE**

LGKZNG43-2023-JAN

**REGION: ALL** 

**Application Number:** APP0148892 Gazette Number: LGKZNG43-2023-JAN 2) Applicant: MP SITHOLE 3) 4) Applicant Address: ID NO. 8606295716084 Association: POMEROY TAXI ASSOCIATION **POMEROY** 3020 **Existing Licence Holder:** NOT APPLICABLE **ID NO.** NOT APPLICABLE **Existing Licence Holder Address:** 5) 6) NOT APPLICABLE Type of application: NEW OPERATING LICENCE **Operating Licence Number: NOTAVAILABLE** 7) 8) Vehicle Type: MINIBUS 1 X 15 (SEATED) + 0 (STANDING) 9) 10) Region: UMZINYATHI 11) 2001BC11008Z10053076 - APPROVED ROUTES POMEROY TAXI ASSOCIATION POMEROY TO JOHANNESBURG:
ALTERNATIVE 1 FROM: POMEROY TAXI RANK (SHEPSTONE STREET) TURN RIGHT INTO R33 POMEROY FOLLOW R33 TO HELPMEKAAR, FOLLOW R33
TO WILSON STREET, DUNDEE, FROM WILSON ST TURN LEFT INTO VICTORIA STREET (R68), FROM VICTORIA STREET TURN RIGHT INTO KARL
LANDMAN STREET (R68), FROM KARL LANDMAN STREET FOLLOW R68, FROM R68 TURN RIGHT INTO R621, FOLLOW R621 TO HATTINGSPRUIT, FROM
HATTINGSPRUIT FOLLOW R621 TO DANNHAUSER, FROM DANNHAUSER FOLLOW R621 TO N11 TURN RIGHT ONTO N11 FOLLOW N11 TO NEWCASTLE,
FROM NEWCASTLE TURN LEFT ONTO R34 (MEMEL), FOLLOW R34 TO MEMEL, FOLLOW R34 TO VREDE, FOLLOW R34 TO COMELIA (R103), FOLLOW
R103 TO VILLERS, FROM VILLERS TURN RIGHT ONTO N3, FOLLOW N3 TO HEIDELBURG, FOLLOW N3 TO JOHANNESBURG, FROM N3 TURN LEFT ONTO
M2, FROM M2 OFF- RAMP ONTO SIEMERT ROAD (M31), FROM SIMERT ROAD (M31) FOLLOW INTO END STREET, FROM END STREET OF RAMP ONTO
ANDERSON STREET, FROM ANDERSON STREET TO NUGGET STREET, FROM NUGGET STREET TURN LEFT INTO COMMISSIONER STREET, FROM DEVILLERS
STREET TURN LEFT INTO WANDERERS, FROM WANDERERS TURN LEFT INTO NOORD STREET JOHANNESBURG RAILWAY STATION TAXI RANK. 12.1 RETURN. POMEROY TO JOHANNESBURG ALTERNATIVE 2 FROM POMEROY TAXI RANK (SHEPSTONE STREET) TURN RIGHT INTO R33 POMEROY, FOLLOW R33 TO HELPMEKAAR, FOLLOW R33 TO WILSON STREET, DUNDEE, FROM WILSON STREET TURN LEFT INTO VICTORIA STREET (R68), FROM VICTORIA STREET TURN RIGHT INTO KARL LANDMAN STREET (R68), FROM KARL LANDMAN STREET FOLLOW R68, FROM R68 TURN RIGHT INTO R621 FOLLOW R621 TO HATTINGSPRUIT, FROM LANDMAN STREET (R68), FROM KARL LANDMAN STREET FOLLOW R68, FROM R68 TURN RIGHT INTO R621 FOLLOW R621 TO HATTINGSPRUIT, FROM HATTINGSPRUIT FOLLOW R621 TO HATTINGSPRUIT, FROM DANNHAUSER, FROM DANNHAUSER, FROM R621 TO N11, TURN RIGHT N11, FOLLOW N11TO NEWCASTLE BYPASS, FROM NEWCASTLE BYPASS FOLLOW N11 TO VOLKSRUS (LAINGSNEK STREET), FROM LAINGSNEK STREET TURN LEFT INTO JOUBERT STREET, FROM JOUBERT STREET TURN RIGHT INTO DAN PIENAAR STREET (R543), FROM DAN PIENAAR STREET TURN RIGHT ONTO R23 FOLLOW R23 TO STANDERTON (BOTHA STREET), FROM BOTHA STREET TURN LEFT INTO KROG STREET, FROM KROG STREET EXIT STANDERTON ON R23 FOLLOW R23 PAS GREYLINGSTAD, FOLLOW R23 PASS BALFOUR, FOLLOW R23 TO HEILDELBURG, AT HEILDELBURG TURN RIGHT ONTO N3 JOHANNESBURG, FOLLOW N3 TO JOHANNESBURG, FROM N3 TURN LEFT ONTO M2, FROM M2 OFF RAMP ONTO SIEMERT ROAD (M31), FROM SIEMERT ROAD (M31), FROM SIEMERT ROAD (M31), FROM SIEMERT ROAD (M31), FOLLOW INTO END STREET 12.2 2001BC2001BC00053078 - POMEROY TO TUGELA FERRY FROM POMEROY TAXI (SHEPSTONE STREET) TURN LEFT ONTO R33 FOLLOW R33 TO TUGELA FERRY TAXI RANK OFF- LOAD & LOAD AND RETURN 2001BC2001BC00053098 - FROM POMEROY TAXI ASSOCIATION TO POINT WITHIN PROVINCE OF KZN ONLY. NO PICKING UP OR SETTING DOWN OF 12.3 PASSENGERS EN ROUTES. 12.4 2001BC2001BC00053099 - FROM POMEROY TAXI ASSOCIATION TO POINT WITHIN PROVINCE OF KZN ONLY.NO PICKING UP OR SETTING DOWN OF PASSENGERS EN ROUTES. 12.5 2001BC2207BP10053084 - POMEROY TO DUNDEE FROM POMEROY TAXI RANK (SHEPSTONE STREET) TURN LEFT ONTO R33 FOLLOW R33 TO HELPMEKAAR, FOLLOW R33 TO WILSON STREET, DUNDEE, FROM WILSON STREET (R68) TURN RIGHT INTO VICTORIA STREET (R68), FROM VICTORIA STREET (R68) TURN LEFT INTO TAXI RANK OFF LOCAL AND LOAD AND RETURN. KZNNRCBC601NS115122 - FROM POMEROY TAXI RANK (SHEPSTONE STREET) TURN LEFT INTO R33, TURN RIGHT P363(EMZWENI) PASS EMSITHA OFF LOAD AND LOAD, ENTANYEZULU OFF LOAD AND LOAD, STRAIGHT TO MACHIJANE ROAD OFF LOAD AND LOAD, MKHAMU OFF LOAD AND LOAD, TURN RIGHT TO KWALIDIMBI OFF LOAD AND LOAD AND RETURN USING THE SAME ROUTE. 12.6 KZNNRCBC601NS115153 - FROM POMEROY TAXI RANK TURN RIGHT INTO R33, FOLLOW R33 PASS BHOVINI TURN LEFT TO P32 OFF LOAD AND LOAD, PASS MOZANE OFF LOAD AND LOAD, KWAMAYITHANQAZE OFF LOAD AND LOAD, FOLLOW HELPMEKAAR ROAD (P32) AND TURN LEFT P361 PASS DOUGLUS OFF LOAD AND LOAD, STRAIGHT TO ELENGE OFF LOAD AND LOAD AND RETURN BACK USING THE SAME ROUTE. 12.7 KZNNRCBC601NS115184 - POMEROY TO EMTHALENI FROM POMEROY TAXI RANK TURN LEFT INTO R33, FOLLOW R33 AND TURN LEFT D2287, PASS GORDIN OFF LOAD AND LOAD, GO STRAIGHT WITH 12.8 D2287 TO STARS OFF LOAD AND LOAD, PASS EMTHALENI OFF LOAD AND LOAD AND RETURN USING THE SAME ROUTE. KZNNRCBC601NS115215 - FROM POMEROY TAXI RANK TURN LEFT INTO R33, FOLLOW R33, TURN RIGHT INTO P281, FOLLOW P281 PASS ESTHUBINI 12.9 PICK AND DROP, FOLLOW P281 PASS KWASHANGASE PICK AND DROP, FOLLOW P281 PASS GUNJANE OFF LOAD AND LOAD, FOLLOW P281 PASS KWAMNYOVU PICK AND DROP, PASS EZWENI, PASS KWANOGEJANE, KWAKHATHELA OFF LOAD AND LOAD UP TO EMANGWENI, ESDIBE PICK AND DROP AND RETURN USING THE SAME ROUTE. KZNNRCBC601NS115246 - POMEROY TO EMZENI FROM POMEROY TAXI RANK (SHEPSTONE STREET) TURN LEFT INTO R33, FOLLOW R33 THEN TURN RIGHT INTO P281 PASS ESTHUBINI OFFLOAD AND LOAD, FOLLOW P281 TO KWASHANGASE PICK AND DROP, FOLLOW P281 PASS KWAMNYOVU OFFLOAD AND LOAD, PASS EMZWENI PICK AND DROP 12.10 AND RETURN USING THE SAME ROUTE. 12.11 KZNNRCBC601NS115277 - FROM POMEROY TAXI RANK (SHEPSTONE STREET) TURN LEFT INTO R33 FOLLOW R33 TO ROAD FOUR PICK AND DROP, PASS GWAMANDA PICK AND DROP, PASS MAKHANKANÈ PICK AND DROP, PASS MQAWENI PICK AND DROP, PASS CHWAKA THEN TURN LEFT INTO D1273 FOLLOW D1273 PASS EMBONGOLWENI PICK AND DROP, PASS ESKHALENI PICK AND DROP PASS ESDAKENI PICK AND DROP, PASS KWATHISINI PICK AND DROP, PASS KWATHUSINI UP TO KWANOCOMBOSHE PICK AND DROP AND RETURN BACK USING THE SAME ROUTE KZNNRCBC601NS115308 - FROM POMEROY TAXI RANK (SHEPSTONE STREET) TURN LEFT INTO R33 FOLLOW R33 UP TO ROAD FOUR PICK AND DROP GWAMANDA PICK AND DROP, PASS MAKHANKANE PICK AND DROP, PASS MQAWENI PICK AND DROP, PASS CHWAKA THEN TURN LEFT INTO D1273 FOLLOW D1273 PASS EMBONGOLWENI PICK AND DROP, PASS ESKHALENI THAN TURN RIGHT TO KWAGXOBANYAWO PICK AND DROP AND RETURN USING THE SAME ROUTE. 12.12

KZPRERC2802371 - POMEROY TO EMAHLABA
FROM POMEROY TAXI RANK (SHEPSTONE STREET) TURN LEFT INTO R33 FOLLOW R33 TO ROUD FOUR PICK AND DROP TURN LEFT INTO P365
GWAMANDA PICK AND DROP PASS MAKHANKANE THEN TURN LEFT P365 PASS NTILI PICK AND DROP PASS EHAWINI, EMNGENI, EMAZABELA,
EMAHLABA PICK AND DROP AND RETURN BACK USING THE SAME ROUTE.



LGKZNG43-2023-JAN

**REGION: ALL** 

12.14

KZPRERC2802420 - POMEROY TO OTHAME
FROM POMEROY TAXI RANK (SHEPSTONE STREE) TURN LEFT INTO R33 FOLLOW R33 TO ROAD FOUR PICK AND DROP, FOLLOW GWAMANDA PICK
AND DROP, PASS MAKHANKANE PICK AND DROP, PASS MQAWENI PICK AND DROP, PASS CHWAKA THEN TURN LEFT INTO D1273 FOLLOW D1273
PASS EMBONGOLWENI PASS ESIKHALENI PICK AND DROP FOLLOW D1273 THEN TURN RIGHT KWADUMA PICK AND DROP PASS OSIZWENI PICK AND
DROP PASS EMAWELE PICK AND DROP UP TO OTHAME PICK AND DROP AND RETURN BACK USING THE SAME ROUTE.

12.15

KZPRERC2802469 - POMEROY TO GREYTOWN
FROM GREYTOWN TAXI RANK (SHEPSTONE STREET) TURN LEFT INTO R33 FOLLOW R33 PASS TUGELA FERRY PASS KOPI, PASS KEATES DRIFT,
PASS NGOME AND DROP OFF, FOLLOW R33 THEN TURN RIGHT INTO R74, FOLLOW R74 AND TURN LEFT INTO BELL STREET AND TURN LEFT INTO
SARGEANT STREET UP TO GREYTOWN TAXI RANK DROP OFF AND PICK UP AND RETURN USING THE SAME ROUTE.



LGKZNG43-2023-JAN

**REGION: ALL** 

1) Application Number: APP0148894

3) Applicant: SV NYEMBE ID NO. 8009295607082

ID NO. 8009295607082 Association: KLIPRIVER TAXI ASSOCIATION

5) Existing Licence Holder: NOT APPLICABLE

ID NO. NOT APPLICABLE

7) Type of application: NEW OPERATING LICENCE

9) Vehicle Type: MINIBUS

11) Region: UTHUKELA

2) Gazette Number: LGKZNG43-2023-JAN

4) Applicant Address: PRIVATE BAG 9984 LADYSMITH

6) Existing Licence Holder Address:

NOT APPLICABLE

8) Operating Licence Number: NOTAVAILABLE

10) 1 X 15 (SEATED) + 0 (STANDING)

12.1 2202DG2100BF00051104 - DRIEFONTEIN TO LADYSMITH

FROM APPROVED TAXI RANK IN MATHONDWANE TAXI RANK TO STATION POINT IN NGOGO THROUGH DRIEFONTEIN ROAD D837, FROM NGOGO ALONG DRIEFONTEIN ROAD, D837, TURN OFF RANJIESVLAKTE, LOAD AND OFF LOAD, ALONG DRIEFONTEIN ROAD D837 GUDLINTABN TURN OFF LOAD AND OFFLOAD ALONG DRIEFONTEIN ROAD D837 LIVEN LEFT INTO WATERSHED AND BALDASKRAAL, LOAD AND OFF LOAD AND BACK TO DRIEFONTEIN ROAD D837, INTO DOORNHOEK, TURN OFF LOAD AND OFF LOAD ALONG DRIEFONTEIN ROAD D837 MTATENI, TURN OFF, LOAD AND OFF LOAD, ALONG DRIEFONTEIN ROAD, D837 NTSHALINSTHALI, TURN OFF, LOAD AND OFF LOAD, ALONG DRIEFONTEIN ROAD, D837 NTSHALINSTHALI, TURN OFF, LOAD AND OFF LOAD, ALONG DRIEFONTEIN ROAD, D837 NTSHALINSTHALI, TURN OFF, LOAD AND OFF LOAD, ALONG DRIEFONTEIN ROAD, D837, TURN INTO NEWCASTLE ROAD N11, TURN LEFT INTO THOMPSON ROAD, ALONG THOMPSON ROAD, ROAD INTO ILLING ROAD, OFF LOAD AND TURN RIGHT INTO ALFRED STREET, TURN LEFT INTO CRAWSHAW ROAD INTO LYELL STREET AND TURN LEFT INTO LYELL STREET TAXI RANK. ALTERNATIVELY FROM ALFRED STREET TURN LEFT INTO MURCHISON STREET, TURN LEFT INTO KING STREET, TURN LEFT INTO LYELL STREET, TURN RIGHT INTO LYELL STREET TAXI RANK, AND BACK TO ILLING ROAD

FROM ILLING ROAD TAXI RANK TURN LEFT INTO ILLING ROAD, TURN RIGHT INTO ALFRED STREET ALONG ALFRED STREET TURN RIGHT INTO NEWCASTLE ROAD, ALTERNATIVELY FROM ILLING ROAD TAXI RANK TURN RIGHT INTO ILLING ROAD INTO THOMPSON ROAD, TURN RIGHT INTO NEWCASTLE ROAD N11, TURN LEFT INTO DRIEFONTEIN B037 ROAD ALONG DRIEFONTEIN ROAD INTO NTSHALINTSHALI TURN OFF AND LOAD AND OFFLOAD INTO MTATCNI TURN OFF LOAD AND OFFLOAD, ALONG DRIEFONTEIN ROAD B37 TO DOORNHOEK TURN OFF LOAD AND OFFLOAD, ALONG DRIEFONTEIN ROAD TURN RIGHT INTO WATERSHED AND BALDASKRAAL LOAD AND OFFLOAD BACK TO DRIEFONTEIN ROAD, TURN RIGHT INTO DRIEFONTEIN ROAD AND TURN OFF LOAD AND OFFLOAD, DRIEFONTEIN ROAD, RANJIESVLAKTE TURN OFF LOAD AND OFFLOAD INTO NGOGO BACK TO MATHONDWANE TAXI RANK AS PER FORWARD ROUTE.



LGKZNG43-2023-JAN

**REGION: ALL** 

Application Number: APP0148896

Applicant: J NYEMBE 3)

ID NO. 6101055478085 Association: KLIPRIVER TAXI ASSOCIATION

4) **Applicant Address:** 

LADYSMITH

2)

**Existing Licence Holder Address:** NOT APPLICABLE 6)

Type of application: NEW OPERATING LICENCE 7)

**Existing Licence Holder:** NOT APPLICABLE **ID NO.** NOT APPLICABLE

Vehicle Type: MINIBUS 9) Region: UTHUKELA 11)

**Operating Licence Number: NOTAVAILABLE** 8)

Gazette Number: LGKZNG43-2023-JAN

1 X 15 (SEATED) + 0 (STANDING) 10)

12.1 2202DJ2100BF00051124 - HOBSLAND TO LADYSMITH / LYELL STREET TAXI RANK.

INBOUND.

5)

FROM APPROVED TAXI RANK D 343 ROAD, ALONG D343 ROAD, LOAD AND OFF LOAD PASSENGERS, ALONG D343 ROAD, EMHLANGANYELWA, TURN OFF, LOAD AND OFF LOAD D343 ROAD NGOJE, TURN OFF, LOAD AND OFF LOAD ALONG D343 ROAD KWA-MANZINI TURN OFF, LOAD AND OFF LOAD ALONG D343 ROAD INTO HYDEPARK ROAD, OFF LOAD ONLY, ALONG HYDE PARK INTO DIAMOND ROAD, ALONG DIAMOND ROADS, OFF LOAD ONLY, ALONG DIAMOND ROAD, TURN LEFT INTO EGERTON ROAD ALONG, TURN RIGHT INTO MURCHISON STREET, TURN LEFT INTO ALEXANDER STREET, ALONG ALEXANDRA STREET TURN RIGHT INTO LYELL STREET AND TURN LEFT INTO APPROVED TAXI RANK IN OK.

OUTBOUND

FROM LYELL STREET TAXI RANK OPPOSITE OK TURN RIGHT INTO LYELL STREET, ALONG LYELL STREET, INTO CRAWSHAW ROAD, TURN LEFT INTO ALBERT STREET, TURN RIGHT INTO MURCHISON STREET, TURN LEFT INTO EGERTON ROAD, TURN RIGHT INTO DIAMOND ROAD, INTO HYDE PARK ROAD, INTO D343 ROAD, TURN OFF NGOJE, LOAD AND OFFLOAD D343, TURN OFF LOAD AND AND OFFLOAD D343, TURN OFF LOAD AND AND OFFLOAD D343, TURN OFF LOAD D343, TURN OFFLOAD D343 ROAD, TURN OFF NGOJE, LOAD AND OFFLOAD D343 ROAD INTO APPROVED TAXI RANK AT HOBSLAND.



LGKZNG43-2023-JAN

**REGION: ALL** 

Application Number: APP0148897

Applicant: JL MVELASE 3)

ID NO. 7503055347088 Association: KLIPRIVER TAXI ASSOCIATION

2) Gazette Number: LGKZNG43-2023-JAN

4) **Applicant Address:** 

PO BOX 21 COLENSO

3360

**Existing Licence Holder Address:** NOT APPLICABLE 6)

Type of application: NEW OPERATING LICENCE 7)

**Existing Licence Holder:** NOT APPLICABLE **ID NO.** NOT APPLICABLE

Vehicle Type: MINIBUS 9)

Operating Licence Number: NOTAVAILABLE 8)

1 X 15 (SEATED) + 0 (STANDING) 10)

Region: UTHUKELA 11)

5)

12.1 2202DH2100BF00051127 - ROSBOOM TO LADYSMITH / LYLEE STREET TAXI RANK.

INBOUND

A. FROM ROSBOOM TAXI RANK D367 INTO SKIETDRIEFT ROAD OR PROCEED ALONG ROSBOOM ROAD AND TURN LEFT INTO R103 OFFLOAD AND LOAD OR ALONG SKIETDRIFT OFFLOAD AND LOAD, TURN INTO KLIPOORT, TURN INTO R103 AND TURN RIGHT INTO N11 AND TURN INTO LYLEE STREET TAXI RANK.

B. FROM INSIMBINI TAXI RANK IN ROSBOOM GOODHOPE D367 TURN LEFT INTO R103 OFFLOAD AND LOAD AND TURN RIGHT INTO N11 INTO LYELL STREET TAXI RANK.

C. FROM LYELL STREET TAXI RANK TURN LEFT INTO QUEEN STREET AND TURN LEFT INTO LYELL STREET INTO N11 AND TURN LEFT INTO R103
ROAD AND TURN RIGHT INTO SKIETDRIFT ROAD AND TURN INTO KIPOORT, OFFLOAD AND LOAD ALONG KLIPOORT AND TURN INTO D367 ROAD AND
TURN RIGHT INTO ROSBOOM TAXI RANK. ALTERNATIVELY, FROM R103 ROAD TURN RIGHT INTO D367 OFFLOAD AND LOAD THEN PROCEED INTO INSIMBINI TAXI RANK, GOOD HOPE



LGKZNG43-2023-JAN

**REGION: ALL** 

1) Application Number: APP0148898

3) Applicant: SM THUSI

ID NO. 7904095753089

Association: KLIPRIVER TAXI ASSOCIATION

Existing Licence Holder: NOT APPLICABLE 5)

**ID NO. NOT APPLICABLE** 

Type of application: NEW OPERATING LICENCE 7)

Vehicle Type: MINIBUS 9)

Region: UTHUKELA

2) Gazette Number: LGKZNG43-2023-JAN

4) **Applicant Address:** 

EZAKHENI

**Existing Licence Holder Address:** NOT APPLICABLE 6)

8) Operating Licence Number: NOTAVAILABLE

1 X 15 (SEATED) + 0 (STANDING) 10)

12.1 2202DH2100BF00051106 - EZAKHENI TO LADYSMITH/EMNAMBITHI

11)

INSOUND.
FROM APPROVED TAXI RANK AT SECTION E SUPERMARKET, CHIEF LUTHULI STREET TURN RIGHT INTO MOSES MABIDA STREET, TURN LEFT INTO P333 ROAD, TURN RIGHT INTO PIETERS ROAD, TURN LEFT TO HELPMEKAAR ROAD, DANSKRAAL LOAD AND OFFLOAD, PROCEED TO HELPMEKAAR ROAD, TURN LEFT INTO NEWCASTLE ROAD AND TURN LEFT INTO THOMPSON ROAD, ILLING ROAD LOAD AND OFFLOAD, TURN RIGHT INTO ALFRED STREET, TURN LEFT INTO CRAWSHAW ROAD INTO LYELL STREET TURN LEFT INTO LYELL STREET, ALTERNATIVELY, PROCEED ALONG ALFRED STREET TURN LEFT INTO MURCHISON STREET OFF LOAD ALONG MURCHISON AND TURN LEFT INTO KING STEED AND LEFT INTO LYELL STREET AND TURN LEFT INTO KING STEED AND LEFT INTO LYELL STREET AND THE ROAD. TURN RIGHT INTO LYELL STREET TAXI RANK.

TURN LEFT INTO D287 ROAD ALONG D287 OFFLOAD AND LOAD, TURN LEFT INTO BEWCASTLE ROAD N11, TURN LEFT INTO DRIEFONTEIN ROAD, TURN LEFT INTO D287 ROAD ALONG D287 OFFLOAD AND LOAD, TURN LEFT OR RIGHT INTO ESIDAKENI BURFORD TAXI RANK.

NB: LOAD AND OFFLOAD AT APPROVED AREAS ONLY.

12.2 2202DH2100BF00051107 - EZAKHENI E SECTION TO PIETERS INDUSTRIAL AREA.

INBOUND.

FROM SECTION E SUPERMARKET, CHIEF LUTHULI STREET TURN LEFT INTO MOSES MABIDA STREET ALONG MOSES MABIDA STREET, ALONG MOSES MADIBA, TURN RIGHT INTO RHOLIHLANHLA ROAD, ALONG RHOLIHLANHLA INTO PIETERS INDUSTRIAL AREA.

OR

FROM SECTION E SUPERMARKET, CHIEF ALBERT LUTHULI STREET, TURN RIGHT INTO MOSES MADIBA STREET, ALONG MOSES MADIBA STREET, TURN LEFT INTO P333 ROAD, ALONG P333 ROAD, INTO PIETERS INDUSTRIAL AREA



LGKZNG43-2023-JAN

**REGION: ALL** 

1) Application Number: APP0148900

Applicant: SF KHANYILE 3)

ID NO. 9707235294080 Association: KLIPRIVER TAXI ASSOCIATION

Existing Licence Holder: NOT APPLICABLE 5)

**ID NO. NOT APPLICABLE** 

Type of application: NEW OPERATING LICENCE 7)

Vehicle Type: MINIBUS 9)

Region: UTHUKELA 11)

2) Gazette Number: LGKZNG43-2023-JAN

4) **Applicant Address:** 

> **EZAKHENI** 3381

**Existing Licence Holder Address:** NOT APPLICABLE 6)

8) Operating Licence Number: NOTAVAILABLE

1 X 15 (SEATED) + 0 (STANDING) 10)

12.1 2202DH2100BF00051106 - EZAKHENI TO LADYSMITH/EMNAMBITHI

FROM APPROVED TAXI RANK AT SECTION E SUPERMARKET, CHIEF LUTHULI STREET TURN RIGHT INTO MOSES MABIDA STREET, TURN LEFT INTO P333 ROAD, TURN RIGHT INTO PIETERS ROAD, TURN LEFT TO HELPMEKAAR ROAD, DANSKRAAL LOAD AND OFFLOAD, PROCEED TO HELPMEKAAR ROAD, TURN LEFT INTO NEWCASTLE ROAD AND TURN LEFT INTO THOMPSON ROAD, ILLING ROAD LOAD AND OFF LOAD, TURN RIGHT INTO ALFRED STREET, TURN LEFT INTO CRAWSHAW ROAD INTO LYELL STREET TURN LEFT INTO LYELL STREET, ALTERNATIVELY, PROCEED ALONG ALFRED STREET TURN LEFT INTO MURCHISON STREET OFF LOAD ALONG MURCHISON AND TURN LEFT INTO KING STEED AND LEFT INTO LYELL STREET AND TURN RIGHT INTO LYELL STREET TAXI RANK.

TURN LEFT INTO D287 ROAD ALONG D287 OFFLOAD AND LOAD, TURN LEFT INTO BEWCASTLE ROAD N11, TURN LEFT INTO DRIEFONTEIN ROAD, TURN LEFT INTO D287 ROAD ALONG D287 OFFLOAD AND LOAD, TURN LEFT OR RIGHT INTO ESIDAKENI BURFORD TAXI RANK.

NB: LOAD AND OFFLOAD AT APPROVED AREAS ONLY.

12.2 2202DH2100BF00051107 - EZAKHENI E SECTION TO PIETERS INDUSTRIAL AREA.

INBOUND.

FROM SECTION E SUPERMARKET, CHIEF LUTHULI STREET TURN LEFT INTO MOSES MABIDA STREET ALONG MOSES MABIDA STREET, ALONG MOSES MADIBA, TURN RIGHT INTO RHOLIHLANHLA ROAD, ALONG RHOLIHLANHLA INTO PIETERS INDUSTRIAL AREA.

OR

FROM SECTION E SUPERMARKET, CHIEF ALBERT LUTHULI STREET, TURN RIGHT INTO MOSES MADIBA STREET, ALONG MOSES MADIBA STREET, TURN LEFT INTO P333 ROAD, ALONG P333 ROAD, INTO PIETERS INDUSTRIAL AREA



LGKZNG43-2023-JAN

**REGION: ALL** 

1) Application Number: APP0148901

Applicant: VSO GAMEDE 3)

ID NO. 6601155468084 Association: KLIPRIVER TAXI ASSOCIATION

**Existing Licence Holder:** NOT APPLICABLE **ID NO.** NOT APPLICABLE

51 DIANTHUS ROAD ACACIAVIILE

2)

4)

**Existing Licence Holder Address:** NOT APPLICABLE 6)

**Applicant Address:** 

Type of application: NEW OPERATING LICENCE 7)

Vehicle Type: MINIBUS 9)

**Operating Licence Number: NOTAVAILABLE** 8)

Gazette Number: LGKZNG43-2023-JAN

1 X 15 (SEATED) + 0 (STANDING) 10)

Region: UTHUKELA 11)

12.1 2202DH2202DH00051139 - LYELL STREET TO PROVINCIAL HOSPITAL.

INBOUND.

FROM LYELL STREET TAXI RANK, TURN LEFT INTO QUEEN STREET, TURN LEFT INTO KEATE STREET, TURN RIGHT INTO PORT ROAD, OR FROM LYELL STREET, TURN LEFT INTO QUEEN STREET INTO QUEEN STREET, TURN LEFT INTO LYELL STREET, TURN RIGHT INTO KING STREET INTO PORT ROAD, TURN LEFT INTO CARBINEER ROAD, TURN RIGHT INTO MALCOLM ROAD, TURN LEFT INTO PROVINCIAL HOSPITAL TAXI RANK.

5)

FROM PORT ROAD INTO HARRISMITH ROAD. TURN LEFT INTO HOSPITAL ROAD TURN LEFT INTO MALCOLM ROAD. RIGHT INTO PROVINCIAL HOSPITAL

OUTBOUND

FROM PROVINCIAL HOSPITAL TAXI RANK, TURN LEFT INTO MALCOLM ROAD, TURN RIGHT INTO CARBINEER ROAD, INTO PORT ROAD, OR PROVINCIAL HOSPITAL TAXI RANK, TURN LEFT INTO MALCOLM ROAD, INTO HOSPITAL ROAD, TURN RIGHT INTO HARRISMITH INTO PORT ROAD INTO KING STREET, TURN LEFT INTO LYELL STREET, TURN RIGHT INTO LYELL STREET TAXI RANK IN LADYSMITH.

12.2 2202DI2202DH00051075 - STEADVILLE TO LADYSMITH / LYELL STREET TAXI RANK

FROM STEADVILLE TAXI RANK AT MADIBA STREET, JOIN CEMETRY ROAD, TURN LEFT TO ILIING ROAD, OFF AND LOAD PASSENGERS, TURN RIGHT TO ALFRED STREET, TURN LEFT TO CRAWSHAW ROAD, JOIN LYELL STREET, TURN LEFT TO LYELL STREET TAXI RANK.

THE TAXI RANK.

1. TO MET LEE STREET, JOIN CRAWSHAW ROAD, TURN RIGHT TO LYELL STREET, JOIN CRAWSHAW ROAD, TURN RIGHT TO ALFRE
STREET, TURN LEFT TO ILLING ROAD, OFF LOAD AND LOAD PASSENGERS, TURN RIGHT TO CEMETERY ROAD, JOIN MADIBA ROAD AT STEADVILLE
TAXI RANK. FROM LYELL STREET TAXI RANK, TURN LEFT TO QUEEN STREET, TURN RIGHT TO LYELL STREET, JOIN CRAWSHAW ROAD, TURN RIGHT TO ALFRED

12.3 2202DI2202DH00051076 - STEADVILLE TO PIETERS INDUSTRIAL AREA.

FROM STEADVILLE TAXI RANK, JOIN MADIBA ROAD, TURN LEFT TO TSAKANE ROAD, TURN RIGHT TO PIETERS ROAD, AND PROCEED TO PIETERS INDUSTRIAL AREA, RETURN USING THE SAME ROUTE



LGKZNG43-2023-JAN

**REGION: ALL** 

3) Applicant: NK. LUTHULI (ID.NO., 700021 198088 Association: MAPLABATHINI-ULUNDI TRANS. ASSOCIATION 3838 (ID.NO.) 100021 198088 (ID.NO.) 100021 198088 (ID.NO.) 100021 198088 (ID.NO.) 100021 198088 (ID.NO.) 100021 198088 (ID.NO.) 100021 198088 (ID.NO.) 100021 198088 (ID.NO.) 100021 198088 (ID.NO.) 100021 198088 (ID.NO.) 100021 198088 (ID.NO.) 100021 198088 (ID.NO.) 100021 198088 (ID.NO.) 100021 198088 (ID.NO.) 100021 19808 (ID.NO.) 1000	1)	Application Number: APP0148904	2)	Gazette Number: LGKZNG43-2023-JAN
ID NO. 7799021194988 ASSOCIATION JULIUDI STATEMENT MATHABATHINI-JULIUDI TRANS. ASSOCIATION JULIUDI STATEMENT MATHABATHINI-JULIUDI TRANS. ASSOCIATION JULIUDI STATEMENT MATHABATHINI-JULIUDI TRANS. ASSOCIATION JULIUDI STATEMENT MATHABATHINI-JULIUDI TRANS. ASSOCIATION JULIUDI STATEMENT MATHABATHINI-JULIUDI TRANS. ASSOCIATION JULIUDI STATEMENT MATHABATHINI-JULIUDI TRANS. ASSOCIATION JULIUDI STATEMENT MATHABATHINI-JULIUDI TRANS. ASSOCIATION JULIUDI	1		•	Applicant Address:
SSS8 SSS8 Existing Licence Holder: M SITHOLE B) Existing Licence Holder Address: FO BOX 922 LID NO. 5505125589097 Type of application: DECEASED TRANSFER B) Operating Licence Number: LGXZN0803000196 Yehicle Type: MINIBUS 10) 1 X 15 (SEATED) + 0 (STANDING) Region: ZULULAND Region: ZULULAND 12.1 2269YH21004710051969 - ULUNDI TO DURBAN FROM ULUNDI PLAZA TAXI RANK JOIN PRINCESS MAGGOG ROAD AND JOIN R86, PROCEED LEFT ALONG R86 UNTIL JOINING DOKODWENI RAN STRUCKER IN TO NA. PROCEED ALONG NO UNTIL DURBAN, TURN LEFT INTO ALOCE STREET AND OFF-LOAD, TURN RIGHT UNKNOCH ROAD AND ARRYNES THERE I MAN PORTION COST, TURN LEFT INTO UMALANDAR RIDGE RIDGE NO FOR PROCEED OFF-LOAD, TURN RIGHT UNKNOCH ROAD AND ARRYNES THERE I MAN PORTION FOR STREET INTO UMALANDAR RIDGE RIDGE RIDGE AND PROCEED OFF-LOAD, TURN RIGHT UNKNOCH ROAD AND PROMU LUNDI PLAZA TAXI RANK JOIN PRINCESS MAGGOG ROAD AND PROCEED TO KIND DINIZULU HIGHWAY (R86) AND JOIN R3 AND TURN RPILA STREET TO OR TXIJOR STREET PROMU DECEASED AND AND PRINCESS MAGGOG ROAD AND PROCEED TO KIND DINIZULU HIGHWAY (R86) AND JOIN R34 AND TURN RPILA STREET TO OR TXIJOR STREET RIDGE AND AND PROCEED TO KIND DINIZULU HIGHWAY (R86) AND JOIN R34. AND TURN RPILA STREET TO OR TXIJOR TO STREET RIDGE AND AND PROCEED TO KIND DINIZULU HIGHWAY (R86) AND JOIN R34. TAXI RANK LOAD AND OFF-LOAD RITURN TO PROMU ULUNDI PLAZA TAXI RANK JOIN PRINCESS MAGGOG ROAD ROAD PROCEED TO KIND DINIZULU HIGHWAY (R86) AND JOIN R34. TURN LEFT ROM ULUNDI PLAZA TAXI RANK JOIN PRINCESS MAGGOG ROAD AND PROCEED TO KIND DINIZULU HIGHWAY (R86) AND JOIN R34. TURN LEFT ROM ULUNDI PLAZA TAXI RANK JOIN PRINCESS MAGGOG ROAD AND PROCEED TO KIND DINIZULU HIGHWAY (R86). TURN LEFT INTO R84 AND PROCEED ALDREST THE ROAD INTO VITEND TO MEMORIT TAXI RANK RICHIN TO VITEND TO VITEND TO VITEND TO TX TO VITEND TO	'	ID NO. 7709021194088	,	P O BOX 922
5) Existing Licence Holder MSITHOLE 10 NO. 6501525890907 7) Type of application: DECEASED TRANSFER 8) Operating Licence Minibus: Light X2N08003000196 9) Vehicle Type: MINIBUS 10) 1 X 15 (SEATED) + 0 (STANDING) 110 Region: ZULULAND 111 Zegovin-1006410001900 - ULUNDI TO DURBAN FIGURE MINIBUS 10) 1 X 15 (SEATED) + 0 (STANDING) 112 Zegovin-1006410001900 - ULUNDI TO DURBAN FIGURE MINIBUS 10) 1 X 15 (SEATED) + 0 (STANDING) 113 PROM ULUNDI FLAZA TAXI RANK JOIN PRINCESS MAGGOO FOAD AND JOIN REB. PHOCEED LEFT ALONG REG UNTIL JOINING DOKODWEN RAN STRANGHT MOTO NE PROCESSO AND NA UNITED JOIRBAN, THIS LEFT INTO ALICE STREET AND GFE LOAD, THE NITED THE JOIN ROBERT DESCRIPTION OF FLOAD AND LOAD, PROCEED WITH STANFORT HILL FOAD AND TURN RIGHT UNING DOKODWEN RAN STRANGHT MOTO SERVICE AND AND AND TURN RIGHT LIANGED AND TURN RIGHT UNING DOKODWEN RAN STRANGHT MOTO SERVICE AND AND AND TURN RIGHT LIANGED AND TURN RIGHT UNING DOKODWEN RAN STRANGHT MOTO SERVICE AND AND TURN RIGHT LIANGED AND THE AND TURN RIGHT LIANGED AND THE AND TURN RIGHT LIANGED AND THE AND TURN RIGHT LIANGED AND THE AND TURN RIGHT LIANGED AND THE AND TURN RIGHT LIANGED AND THE AND TURN RIGHT LIANGED AND THE AND TURN RIGHT RIGHT NO TORONDOM AND THE AND TURN RIGHT RIGHT NO TORONDOM AND THE AND TURN RIGHT RIGHT NO TORONDOM AND THE AND TURN RIGHT RIGHT NO TORONDOM AND THE AND TURN RIGHT RIGHT NO TORONDOM AND THE AND TURN RIGHT RIGHT NO TORONDOM AND THE AND TURN RIGHT RIGHT NO TORONDOM AND THE AND TURN RIGHT RIGHT AND TURN RIGHT RIGHT RIGHT RIGHT RIGHT RIGHT RIGHT RIGHT RIGHT RIGHT RIGHT RIGHT		ASSOCIATION: MARILADA I RIMI-ULUNDI TRANS. ASSOCIATION		
Type of application: DECEASED TRANSFER 8, Operating Licence Number: LGKZN0803000196  7) Type of application: DECEASED TRANSFER 8, Operating Licence Number: LGKZN0803000196  7) Vehicle Type: MINIBUS  10) 1 X 15 (SEATED) + 0 (STANDING)  72.1 IS209*H2000H10051909 - LULNOI TO DUIBAN  FROM ULUND FAZA TAAR RAMK, ON PRINCESS MAGGOO BOAD AND JOIN RIS PROCEED LETT ALCING RIS INTIL JOINING DOCUMENT DATA THE RIGHT LINKING DISCOMENT DATA	5)		6)	Existing Licence Holder Address:
9. Vehicle Type: Militial State of the Committee of the C		ID NO. 6505125589087		
9. Vehicle Type: MINISUS 10. 1 X 15 (SEATED) + 0 (STANDING) 11. Region: ZULULAND 11. 2200*W21004R10051989 - ULUNDI TO DURBAN 12. 2200*W21004R10051989 - ULUNDI TO DURBAN 157AG/ITM THO 78. PROCEED ALONG SU MINISUR DURBAN STRAIGHT INTO 78. PROCEED ALONG SU MINISUR DURBAN STRAIGHT INTO 78. PROCEED ALONG SU MINISUR DURBAN STRAIGHT INTO 78. PROCEED ALONG SU MINISUR DURBAN STRAIGHT INTO 88. PROCEED ALONG SU MINISUR DURBAN STRAIGHT INTO 88. PROCEED ALONG SU MINISUR DURBAN STRAIGHT INTO 88. PROCEED ALONG SU MINISUR DURBAN STRAIGHT INTO 88. PROCEED ALONG SU MINISUR DURBAN STRAIGHT INTO 88. PROCEED ALONG SU MINISUR DURBAN STRAIGHT INTO 88. PROCEED WITH STAMFORT HILL ROAD AND TURN RIGHT IN BALLITO JUNCTON. RETURN TO ULUNDI TO SEMPANCESI 12. 2200*W2207X10051905 - ULUNDI TO EMPANCESI 12. 2200*W2207X10051905 - ULUNDI TO EMPANCESI 12. 3200*W2207X10051905 - ULUNDI TO EMPANCESI 12. 3200*W2207X10051905 - ULUNDI TO EMPANCESI 12. 3200*W2200*W10051905 - ULUNDI TO MELMOTH 12. 3200*W2200*W10051905 - ULUNDI TO MELMOTH 12. 3200*W2200*W10051905 - ULUNDI TO MELMOTH 12. 3200*W2200*W10051905 - ULUNDI TO MELMOTH 12. 3200*W2200*W10051905 - ULUNDI TO MELMOTH 12. 3200*W2200*W10051905 - ULUNDI TO MELMOTH 12. 3200*W2200*W10051905 - ULUNDI TO MELMOTH 12. 3200*W2200*W10051905 - ULUNDI TO MELMOTH 12. 3200*W2200*W10051905 - ULUNDI TO MELMOTH 12. 3200*W2200*W10051905 - ULUNDI TO MELMOTH 12. 3200*W2200*W10051905 - ULUNDI TO MELMOTH 12. 3200*W2200*W10051905 - ULUNDI TO MELMOTH 12. 3200*W2200*W10051905 - ULUNDI TO MELMOTH 12. 3200*W2200*W10051905 - ULUNDI TO MELMOTH 12. 3200*W2200*W10051905 - ULUNDI TO MELMOTH 12. 3200*W2200*W10051905 - ULUNDI TO MELMOTH 12. 3200*W2200*W10051905 - ULUNDI TO MELMOTH 12. 3200*W2200*W10051905 - ULUNDI TO MELMOTH 12. 3200*W2200*W10051905 - ULUNDI TO MEMBICESI MAGOGO ROAD AND PROCEED TO KIND DINIZULU HIGHWAY (R86). TURN LEFT INTO GRAD AND PROCEED TO KIND DINIZULU HIGHWAY (R86). TURN LEFT INTO GRAD AND PROCEED TO KIND DINIZULU HIGHWAY (R86). TURN RIGHT INTO NORDOMA 12. 2200*W2200*W10051905 - ULUNDI TO MORGOMA DI MORGOMA DI MOR				3838
12.1 Z269YH200H700S109- ULUNDI TO DURBAN FROM ULUNDI PLAZA TAXI RANK JOIN PRINCESS MAGGOG ROAD AND JOIN R88, PROCEED LEFT ALONG R88 UNTIL JOINING DOKODWENI RANK STRAIGHT INTO MS PROCEED ALONG NS UNTIL DURBAN TURN LEFT INTO ALDE STREET AND OFF LOAD, TURN RIGHT UMMGEN ROAD, INTO ALONG STREET AND OFF LOAD, TURN RIGHT UMMGEN ROAD, INTO ALONG STREET AND OFF LOAD, TURN RIGHT UMMGEN ROAD, INTO ALONG STREET AND OFF LOAD, TURN RIGHT UMMGEN ROAD, INTO ALONG STREET AND OFF LOAD, TURN RIGHT UMMGEN ROAD, INTO ALONG STREET AND OFF LOAD, TURN RIGHT WAS AND ALONG AND ALONG STREET AND OFF LOAD AND JOIN NS NORTH AND JOIN NS NORTH AND JOIN NS NORTH AND JOIN NS NORTH AND JOIN NS NORTH AND JOIN NS NORTH AND JOIN NS NORTH AND JOIN NS NORTH AND JOIN NS NORTH AND JOIN NS NORTH AND JOIN NS NORTH AND JOIN NS NORTH AND JOIN NS NORTH AND JOIN NS NORTH AND JOIN NS NORTH AND JOIN ROAD AND OFF-LOAD RETURN TO THE ADM STREET TO ALONG AND OFF-LOAD RETURN TO THE ADM STREET TO ALONG AND OFF-LOAD RETURN TO THE ADM STREET TO ALONG AND OFF-LOAD RETURN TO THE ADM STREET TO ALONG AND OFF-LOAD RETURN TO THE ADM STREET TO ALONG AND OFF-LOAD AND LORD RETURN TO THE ADM STREET TO ALONG AND OFF-LOAD AND LORD RETURN TO THE ADM STREET TO ALONG AND OFF-LOAD AND LORD RETURN TO THE ADM STREET TO ALONG AND OFF-LOAD AND LORD RETURN TO THE ADM STREET TO ALONG AND OFF-LOAD AND LOAD. PROCEED TO KIND DINIZULU HIGHWAY (RIGH) AND JOIN RS ALD RETURN TO THE ADM STREET CHARLES AND ALONG AND CHARLES AND ALONG AND ALONG AND ALONG AND ALONG AND ALONG AND ALONG AND ALONG AND LOAD. PROCEED TO KIND DINIZULU HIGHWAY (RIGH) AND LOAD. PROCEED TO STREET CHESCENS THE RAILWAY STREET THOS VERHELD RETURN TO LUNDING PLAZA TAXI RANK USING THE SAME ROUTE.  12.5 22669YH220751005109- ULUNDI TO NONGOMA FROM ULUNDI PLAZA TAXI RANK JOIN PRINCESS MAGGOG ROAD AND PROCEED TO KIND DINIZULU HIGHWAY, KIND AND ALONG THE RAILWAY STREET HIGH TO THE RAILWAY STREET HOTO VERHELD RAILWAY STREET HOR THE RAILWAY STREET HOTO VERHELD RAILWAY STREET AND TURN TO LUNDING PLAZA TAXI RANK USING THE SAME ROUTE.  12.6			,	
12.1 2206YH21004R10051909 - ULUNDI TO DURBAN FROM ULUNDI PLAZA TAXI RANK JOIN PRINCESS MAGGOG ROAD AND JOIN R66, PROCEED LEFT ALONG R66 UNTILL JOINING DOKODWENI RAM STRAIGHT MTO NS. PROCEED ALONN SI WITL DURBAN, TURN LEFT INTO ALUCE STREET AND OFF-LOAD, TURN RIGHT UMNGENI ROAD RTO. ARGVLE STREET MM, NORTH COAST, TURN LEFT INTO UMHA.NGA RIDGE INTO N2 NORTH OR PROCEED WITH MM NORTH AND JOIN N2 NORTH BALLITO JUNCTION RETURN TO ULUNDI TO EMPANGENI 12.2 2206YH2207XJ10051905 - ULUNDI TO EMPANGENI 13.2 2206YH2207XJ10051905 - ULUNDI TO EMPANGENI 14.3 PRINCESS MAGGOG ROAD AND PROCEED TO KIND DINIZULU HIGHMAY (R66) AND JOIN R34 AND TURN BIYELA STREET TO OK TAXI RANK, OFFINADINGSS MAGGOG ROAD AND PROCEED TO KIND DINIZULU HIGHMAY (R66) AND JOIN R34 AND TURN BIYELA STREET TO OK TAXI RANK, OFFINADINGS MAGGOG ROAD AND PROCEED TO KIND DINIZULU HIGHMAY (R66) AND JOIN R34 AND TURN BIYELA STREET TO OK TAXI RANK, OFFINADINGSS MAGGOG ROAD AND PROCEED TO KIND DINIZULU HIGHMAY (R66) AND JOIN R34 AND TURN BIYELA STREET TO KE TAXI RANK, OFFINADINGSS MAGGOG ROAD AND PROCEED TO KIND DINIZULU HIGHMAY (R66) AND JOIN R34. TURN LEFT ROM MILUNDI PAZA TAXI RANK, SOIN PRINCESS MAGGOG ROAD AND PROCEED TO KIND DINIZULU HIGHMAY (R66) AND JOIN R34. TURN LEFT ROM MILUNDI PAZA TAXI RANK, SOIN PRINCESS MAGGOG ROAD AND PROCEED TO KIND DINIZULU HIGHMAY (R66). TURN LEFT INTO R54 AND PRIOCEED ALOND THE ROAD INTO WITHVERIC PAZA TAXI RANK USING THE SAME ROUTE.  12.4 2206YH2207SIG0051907 - ULUNDI TO THE RALWAY STATION TAXI RANK. RETURN TO ULUNDI PAZA TAXI RANK USING THE SAME ROUTE  12.5 2206YH220FG DISTORES OLUNDI TO THE RALWAY STATION TAXI RANK. RETURN TO ULUNDI PAZA TAXI RANK USING THE SAME ROUTE  12.5 2206YH220FG DISTORES OLUNDI TO THE RALWAY STATION TAXI RANK. RETURN TO ULUNDI PAZA TAXI RANK USING THE SAME ROUTE  12.6 2206YH220FG DISTORES OLUNDI TO MARDEN  FROM BULUNDI PAZA TAXI RANK SOIN PRINCESS MAGGOG ROAD AND PROCEED TO KIND DINDER AND THE SAME ROUTE  12.6 2206YH220FG DISTORES OLUNDI TO MARDEN  FROM BULUNDI PAZA TAXI RANK SOIN PRINCESS MAGGOG ROAD AN	1		10)	1 X 15 (SEATED) + 0 (STANDING)
FORM ILLUND I PAZA TAXI FAMIC CON FIRICOSD MAGGOO DOAD AND JOIN BIG. PROCEED LETT ALLONG BIG MUTH. JURNING DYKOCKONES HE STREET MAN DOES AND AND LOST STREET MAN DOES AND AND LOST STREET MAN DOES AND AND LOST STREET MAN DOES AND AND LOSD. PROCEED WITH STAMFORT HILL ROAD AND LOND RICHARD MAD THE STREET MAN DOES AND AND LOAD. PROCEED WITH STAMFORT HILL ROAD AND LOND RICHARD MAD LOND RECEIVED WITH STAMFORT HILL ROAD AND LOAD. PROCEED WITH STAMFORT HILL ROAD AND LOAD RECEIVED WITH STAMFORT HI	<u> </u>			
STRAIGHT INTO IS. PROCEED ALONG NS UNTIL DUIRBAN. TURN LEFT INTO ALICE STREET AND OFF-LOAD, TURN RIGHT UND RIGHT IN TORK ON THE THE TOT OR DUIRBAN STATION OFF-LOAD AND LOAD PROCEED WITH SAME FOR THE LIRODA AND TURN RIGHT IN TURN RIGHT IN THE WITH THE LIRODA AND TURN RIGHT IN THE TORK OFF THE TOT OR THE WITH THE LIRODA AND TURN RIGHT IN THE WITH THE LIRODA AND TURN RIGHT IN THE WITH A CONTROL AND THE AND	12.1	2206YH21004R10051909 - ULUNDI TO DURBAN		
FROM LULIND I PLZAT TXI RAIN, JOIN PRINCESS MAGOGO ROAD AND PROCEED TO KIND DINIZULU HIGHWAY (R66) AND JOIN R84 AND TURN PRIZA TAXI RAIK USING THE SAME ROUTE.  2. 206YH2205Y410031906 - ULUNDI TO MELMOTH FROM ULUNDI PLAZA TAXI RAIK USING THE SAME ROUTE.  12.4 206YH2205Y410031906 - ULUNDI TO MELMOTH FROM ULUNDI PLAZA TAXI RAIK, JOIN PRINCESS MAGOGO ROAD AND PROCEED TO KIND DINIZULU HIGHWAY (R66) AND JOIN R34, TURN LEFT MELMOTH, TURN LEFT BITO VICTORIA STREET INTO MELMOTH TAXI RAIK. RETURN TO ULUNDI PLAZA TAXI RAIK USING THE SAME ROUTE.  12.4 206YH22057J810519670 - ULUNDI TO WELMOTH TAXI RAIK. RETURN TO ULUNDI PLAZA TAXI RAIK USING THE SAME ROUTE.  12.6 PROM ULUNDI PLAZA TAXI RAIK, JOIN PRINCESS MAGOGO ROAD AND PROCEED TO KIND DINIZULU HIGHWAY (R66). TURN LEFT INTO R34 AND PROCEED ALONG THE ROAD INTO WELMED AND JOIN PROVIDED AND JOIN PROVIDED AND JOIN PROVIDED AND JOIN PROVIDED AND JOIN PROVIDED AND JOIN PROVIDED AND JOIN PROVIDED AND JOIN PROVIDED AND JOIN PROVIDED AND JOIN PROVIDED AND JOIN PROVIDED AND JOIN PROVIDED AND JOIN R54 AND TO KIND JOIN PROVIDED AND JOIN R54 AND JOIN R54 AND THE SAME ROUTE.  12.5 206YH2209GU10051910 - ULUNDI TO MAKDINI  12.6 206YH2209GU10051910 - ULUNDI TO MAKDINI  12.7 206YH2209GU10051910 - ULUNDI TO JOHANNESBURG  FROM ULUNDI PLAZA TAXI RAIK JOIN PRINCESS MAGOGO ROAD AND JOIN R56, PROCEED UNTIL JOINING R102 AND TURN RIGHT INTO R64 AND PROVIDED AND JOIN R56 AND		STRAIGHT INTO N3. PROCEED ALONG N3 UNTIL DURBAN, TURN LEFT INTO TURN RIGHT INTO OSBORNE TAXI RANK (DURBAN STATION) OFF-LOAD AND ARGYLE STREET (M4) NORTH COAST, TURN LEFT INTO UMHLANGA RIDGE I	ALICE S LOAD, NTO N2	TREET AND OFF-LOAD, TURN RIGHT UMNGENI ROAD (R102) AND PROCEED WITH STAMFORT HILL ROAD AND TURN RIGHT INTO NORTH OR PROCEED WITH M4 NORTH AND JOIN N2 NORTH AT
BIYELA STREET TO OK TAXI RANK (DIR DOUTE  12.3  12.309YH2206YH20051906 - ULUNDI TO MELMOTH  FROM ULUNDI PLAZA TAXI RANK (LINING THE SAME ROUTE)  12.4  12.60YH2207JS10051907 - ULUNDI TO MELMOTH  FROM ULUNDI PLAZA TAXI RANK (JOHN PRINCESS MAGGGO BOAD AND PROCEED TO KIND DINIZULU HIGHWAY (R86) AND JOIN R94, TURN LEFT  FROM ULUNDI PLAZA TAXI RANK (JOHN PRINCESS MAGGGO BOAD AND PROCEED TO KIND DINIZULU HIGHWAY (R86) AND JOIN R94, TURN LEFT  FROM ULUNDI PLAZA TAXI RANK (JOHN PRINCESS MAGGGO BOAD AND PROCEED TO KIND DINIZULU HIGHWAY (R86). TURN LEFT INTO NECED TO KIND DINIZULU HIGHWAY (R86). TURN LEFT INTO R94 AND PROCEED ALONG THE ROAD INTO VRYHEID AND JOIN CHURCH STREET INTO VRYHEID PLAZA TAXI RANK (JOHN AD AND LOAD. PROCEED TISTETOTH CRESCENT STREET DIRECT TO THE RAILWAY STATION TAXI RANK.  FROM ULUNDI PLAZA TAXI RANK JOHN PRINCESS MAGGGO ROAD AND PROCEED TO KIND DINIZULU HIGHWAY, TURN RIGHT INTO R86 AND PR  TO NONGOMA, OFFI-LOAD AND LOAD. RETURN TO ULUNDI PLAZA TAXI RANK USING THE SAME ROUTE.  12.6  12.6  12.6  12.6  12.6  12.6  12.7  12	12.2	2206YH2207XJ10051905 - ULUNDI TO EMPANGENI		
FROM ULUNDI PLAZA TAXI RANK JOIN PRINCESS MAGGGO ROAD AND PROCEED TO KIND DINIZULU HIGHWAY (R66) AND JOIN R94, TURN LEFT 12.4  2209YH22073150651997, ULUNDI TO YHYHEID  FROM ULUNDI PLAZA TAXI RANK JOIN PRINCESS MAGGGO ROAD AND PROCEED TO KIND DINIZULU HIGHWAY (R66) AND JOIN R94 AND PROCED A LONG THE ROAD INTO YHYHEID AND JOIN OHURCH STREET HITO YHYHEID PLAZA TAXI RANK OFFI-LOAD AND LOAD. PROCEED TO STRETCH CRESCENT STREET DIRECT TO THE RAILWAY STATION TAXI RANK. RETURN TO ULUNDI PLAZA TAXI RANK USING THE SAME ROUTE.  12.5  2209YH22076H0051908 - ULUNDI TO NONGOMA  FROM ULUNDI PLAZA TAXI RANK JOIN PRINCESS MAGGGO ROAD AND PROCEED TO KIND DINIZULU HIGHWAY, TURN RIGHT INTO R66 AND PR TO NONGOMA, OFFI-LOAD AND LOAD. RETURN TO ULUNDI PLAZA TAXI RANK USING THE SAME ROUTE.  12.6  2209YH22090U10051910 - ULUNDI TO MANDINI  FROM ULUNDI PLAZA TAXI RANK JOIN PRINCESS MAGGGO ROAD AND JOIN R66, PROCEED TO KIND DINIZULU HIGHWAY, TURN RIGHT PASSING GINGINDIO, OUL TURN RIGHT INTO MANDINI ROAD AND PROCEED TO MANDINI PLAZA TAXI RANK. RETURN TO ULUNDI PLAZA TAXI RANK USING SAME ROUTE.  12.7  2209YH11006210051912 - ULUNDI TO JOHANNESBURG  FROM ULUNDI PLAZA TAXI RANK JOIN PRINCESS MAGGGO ROAD AND JOIN R66, PROCEED UNTIL JOINING R102 AND TURN RIGHT PASSING GINGINDIOLOVIL, TURN RIGHT INTO MANDINI ROAD AND PROCEED TO MANDINI PLAZA TAXI RANK. RETURN TO ULUNDI PLAZA TAXI RANK USING SAME ROUTE.  12.7  2209YH11006210051912 - ULUNDI TO JOHANNESBURG  FROM ULUNDI PLAZA TAXI RANK JOIN PRINCESS MAGGGO ROAD AND JOIN R66 SOUTH, PROCEED AND JOIN R34 NORTH, JOIN N11 NORTH TO PASSING YOLKRUST AND JOIN N3 NORTH AND TURN LEFT INTO VOSLOORUS TAXI RANK, OFFI-LOAD AND REJOIN N3 NORTH, JOIN N11 NORTH TO PASSING YOLKRUST AND JOIN N3 NORTH AND TURN LEFT INTO UNLIND RIGHT TO DEVILLERS STREET AND TURN R68 TO RESPOND N3 NORTH. JOIN N11 NORTH TO PASSING YOLKRUST AND JOIN N3 NORTH AND TURN LEFT INTO INCANDED THE SAME ROUTE.  12.9  2209YH2207FP10051913 - ULUNDI TO NORANDLA  FROM ULUNDI PLAZA TAXI RANK JOIN PRINCESS MAGGGO ROAD AND JOIN R68 SOUTH AND JOIN R68 NORTH.		BIYELA STREET TO OK TAXI RANK, OFFLOADING AND LOADING, REJOIN R3	CEED TO 4 TO MA	D KIND DINIZULU HIGHWAY (R66) AND JOIN R34 AND TURN INTO XWELL OLD TAXI RANK LOAD AND OFF-LOAD. RETURN TO ULUNDI
MELMOTH, TURN LEFT INTO VICTORIA STREET INTO MELMOTH TAXI RANK. RETURN TO ULUNDI PLAZA TAXI RANK USING THE SAME ROUTE.  2.4 2067H2207J510051907 - ULUNDI TO VRYHEID AND JOIN CHURCH STREET INTO VRYHEID PLAZA TAXI RANK, OFF-LOAD AND LOAD. PROCEED TO RESEARCH STREET CHESCAGES THE TOT OF THE RAILWAY STATION TAXI RANK. CHEST THE TOT CHEST AND PROCEED ALONG THE ROAD INTO VRYHEID AND JOIN CHURCH STREET INTO VRYHEID PLAZA TAXI RANK. OFF-LOAD AND LOAD. PROCEED TO STREET CHESCAGES THE TOT OTHE RAILWAY STATION TAXI RANK. CHEST TO THE TAXING THE SAME ROUTE.  2.2069Y122078I10051908 - ULUNDI TO NONGOMA FROM ULUNDI PLAZA TAXI RANK JOIN PRINCESS MAGGGO ROAD AND PROCEED TO KIND DINIZULU HIGHWAY, TURN RIGHT INTO R66 AND PR TO NONGOMA, OFF-LOAD AND LOAD. RETURN TO ULUNDI PLAZA TAXI RANK USING THE SAME ROUTE.  2.2069Y12209QU10651910 - ULUNDI TO MANDID PRINCESS MAGGGO ROAD AND JOIN R66, PROCEED UNTIL JOINING R102 AND TURN RIGHT PASSING GINGINDLOVI, TURN RIGHT INTO MANDINI ROAD AND PROCEED TO MANDINI PLAZA TAXI RANK. RETURN TO ULUNDI PLAZA TAXI RANK USING SAME ROUTE.  12.7 22069Y11008210051912 - ULUNDI TO JOHANNESBURG FROM ULUNDI PLAZA TAXI RANK JOIN PRINCESS MAGGGO ROAD AND JOIN R66 SOUTH, PROCEED AND JOIN R34 NORTH, JOIN N11 NORTH TO PASSING VOLKRUST AND JOIN NS NORTH AND TURN LEFT INTO WANDERERS STREET, PAF TAXI RANK USING THE SAME ROUTE.  2.2069Y12207EP10051913 - ULUNDI TO MANDID LEFT INTO VOSILOORUS TAXI RANK, OFF-LOAD AND REJOIN NS NORTH. JOIN N11 NORTH TO PASSING VOLKRUST AND JOIN NS NORTH AND TURN LEFT INTO WANDERERS STREET, PAF TAXI RANK JOIN PRINCESS MAGGGO ROAD AND JOIN R66 SOUTH AND JOIN R68 NORTH. TURN LEFT INTO WANDERERS STREET, PAF TAXI RANK, DISTREMENT AND TORRED THE SAME ROUTE.  2.2069Y12207EP10051913 - ULUNDI TO NORTH UND LEFT INTO VOSILOORUS TAXI RANK USING THE SAME ROUTE.  2.2069Y12207EP10051913 - ULUNDI TO NORTH UND LEFT INTO WANDERERS STREET AND TURN LEFT INTO WANDERERS STREET, PAF PROMULUNDI PLAZA TAXI RANK USING THE SAME ROUTE.  2.2069Y12207EP10051913 - ULUNDI TO NORTH UND REDARD AND JOIN R66 SOUTH AND JOIN R6	12.3	2206YH2206Y410051906 - ULUNDI TO MELMOTH		
12.4 2206YH2207J510051907 - ULUNDI TO VRYHEID FROM ULUNDI PLAZA TAXI RANK JOIN PRINCESS MAGOGO ROAD AND PROCEED TO KIND DINIZULU HIGHWAY (R66). TURN LEFT INTO R94 AN PROCEED ALONG THE ROAD INTO VRYHEID PLAZA TAXI RANK, OFF-LOAD AND LOAD. PROCEED TS TREET DIRECT TO THE RAILWAY STATION TAXI RANK. RETURN TO ULUNDI PLAZA TAXI RANK USING THE SAME ROUTE.  12.5 2206YH22076H0031990 - ULUNDI TO NONGOMA FROM ULUNDI PLAZA TAXI RANK JOIN PRINCESS MAGOGO ROAD AND PROCEED TO KIND DINIZULU HIGHWAY, TURN RIGHT INTO R66 AND PR TO NONGOMA, OFF-LOAD AND LOAD. RETURN TO ULUNDI PLAZA TAXI RANK USING THE SAME ROUTE.  12.6 2206YH22090U1051910 - ULUNDI TO MANDINI FROM ULUNDI PLAZA TAXI RANK JOIN PRINCESS MAGOGO ROAD AND JOIN R66, PROCEED UNTILL JOINING R102 AND TURN RIGHT PASSING CINIGRNIO ONLY JURN RIGHT RITO MANDINI ROAD AND PROCEED TO MANDINI PLAZA TAXI RANK. RETURN TO ULUNDI PLAZA TAXI RANK USING SAME ROUTE.  12.7 2206YH11008210051912 - ULUNDI TO JOHANNESBURG FROM ULUNDI PLAZA TAXI RANK JOIN PRINCESS MAGOGO ROAD AND JOIN R66 SOUTH, PROCEED AND JOIN R94 NORTH, JOIN N1 NORTH TO PASSING VOLKRUST AND JOIN N3 NORTH AND TURN LEFT INTO VOSLOGIBUS TAXI RANK. GETLOR AND REJOIN N3 NORTH JOIN M1 NORTH EAST TURNING INTO RISKI STREET PROCEED AND JOIN R94 NORTH, JOIN M1 NORTH EAST TURNING INTO RISKI STREET PROCEED AND TURN RIGHT INTO DEVILLERS STREET AND TURN LEFT INTO WANDERERS STREET, PAF TAXI RANK. USING THE SAME ROUTE.  12.8 2206YH10202F010051913 - ULUNDI TO NICKADLA FROM ULUNDI PLAZA TAXI RANK JOIN PRINCESS MAGOGO ROAD AND JOIN R66 SOUTH AND JOIN R68 NORTH. TURN LEFT INTO NIKANDLA RO PROCEED TO NIKANDLA TAXI RANK JOIN PRINCESS MAGOGO ROAD AND JOIN R66 SOUTH AND JOIN R68 NORTH. TURN LEFT INTO NIKANDLA RO PROCEED TO NIKANDLA TAXI RANK JOIN PRINCESS MAGOGO CROAD AND JOIN R66 SOUTH AND JOIN R68 NORTH. TURN LEFT INTO NIKANDLA RO PROCEED TO NIKANDLA TAXI RANK JOIN PRINCESS MAGOGO CROAD AND JOIN R68 SOUTH AND JOIN R68 TO BABANANGO. OFF-LOAD AND LOAD. RETURN TO ULUNDI PLAZA TAXI RANK USING THE SAME ROUTE.  12.10 2206YH10202070051913 - ULUNDI TO NI				
PROCEED ALONG THE ROAD INTO YRYHEID AND JOIN CHURCH STREET INTO YRYHEID PLAZA TAXI RANK, OFF-LOÁD AND LOAD. PROCEED T STREET OR CRESCENT STREET DIRECT TO THE RAILWAY STATION TAXI RANK. RETURN TO ULUNDI PLAZA TAXI RANK USING THE SAME ROUTI  12.5  206YH22076110051908 - ULUNDI TO NONGOMA FROM ULUNDI PLAZA TAXI RANK JOIN PRINCESS MAGOGO ROAD AND PROCEED TO KIND DINIZULU HIGHWAY, TURN RIGHT INTO R66 AND PR TO NONGOMA, OFF-LOAD AND LOAD. RETURN TO ULUNDI PLAZA TAXI RANK USING THE SAME ROUTE.  12.6  2266YH22090110051910 - ULUNDI TO MANDINI FROM ULUNDI PLAZA TAXI RANK JOIN PRINCESS MAGOGO ROAD AND JOIN R66, PROCEED UNTIL JOINING R102 AND TURN RIGHT PASSING GIRINDLOVU, TURN RIGHT INTO MANDINI ROAD AND PROCEED TO MANDINI PLAZA TAXI RANK. RETURN TO ULUNDI PLAZA TAXI RANK USING SAME ROUTE.  12.7  2269YH11008210051912 - ULUNDI TO JOHANNESBURG FROM ULUNDI PLAZA TAXI RANK JOIN PRINCESS MAGOGO ROAD AND JOIN R69 SOUTH- PROCEED AND JOIN R94 NORTH, JOIN N11 NORTH TO PASSING VOLKRUETA RANJ JOIN R9 NORTH AND TURN LEFT INTO VIOSALORIUS TRIANK CAPLODA AND REJOIN R94 NORTH, JOIN N11 NORTH TO FASSING VOLKRUETA RANJ JOIN R9 NORTH AND TURN LEFT INTO VIOSALORIUS TRIANK CAPLODA AND REJOIN R94 NORTH, JOIN N11 NORTH TO TAXI RANK, OFF-LOAD AND LOAD. RETURN TO ULUNDI PLAZA TAXI RANK USING THE SAME ROUTE.  12.8  2206YH2207EP10051913 - ULUNDI TO NKANDLA FROM ULUNDI PLAZA TAXI RANK JOIN PRINCESS MAGOGO ROAD AND JOIN R66 SOUTH AND JOIN R68 NORTH. TURN LEFT INTO WANDERERS STREET, PAF TAXI RANK, OFF-LOAD AND LOAD. RETURN TO ULUNDI PLAZA TAXI RANK USING THE SAME ROUTE.  12.9  2206YH2206YH00051915 - ULUNDI TO NGUTHU VIA BABANANGO FROM ULUNDI PLAZA TAXI RANK USIND PRINCESS MAGOGO ROAD AND JOIN R66 SOUTH AND JOIN R68 NORTH. TURN LEFT INTO NKANDLA RO PROCEED TO NKANDLA TAXI RANK, OFF-LOAD AND LOAD. RETURN TO ULUNDI PLAZA TAXI RANK USING THE SAME ROUTE.  12.10  KPERECEZ970709 - ULUNDI TO MARDEDLANA (LOCAL) FROM ULUNDI PLAZA TAXI RANK USING PRINCESS MAGOGO ROAD AND JOIN R66 SOUTH AND JOIN R68 TO BABANANG, OFF-LOAD AND TURN RIGHT TO JOIN PRINCESS MAGOGO CRO	12.4	, , , , , , , , , , , , , , , , , , ,		
FROM ULUNDI PLAZA TAXI RANK JOIN PRINCESS MAGOGO ROAD AND PROCEED TO KIND DINIZULU HIGHWAY, TURN RIGHT INTO R66 AND PR TO NONGOMA, OFF-LOAD AND LOAD. RETURN TO ULUNDI PLAZA TAXI RANK USING THE SAME ROUTE.  2.208YH2209QU100591910 - ULUNDI TO MANDINI FROM PROCEED TO MANDINI PLAZA TAXI RANK. PROCEED UNTIL JOINING R102 AND TURN RIGHT PASSING GINGINDLOVU, TURN RIGHT INTO MANDINI ROAD AND PROCEED TO MANDINI PLAZA TAXI RANK. RETURN TO ULUNDI PLAZA TAXI RANK USING SAME ROUTE.  2.206YH11008Z10051912 - ULUNDI TO JOHANNESBURG FROM ULUNDI PLAZA TAXI RANK JOIN PRINCESS MAGOGO ROAD AND JOIN R66 SOUTH, PROCEED AND JOIN R34 NORTH, JOIN N11 NORTH TO PASSING VOLKRUST AND JOIN R3 NORTH AND TURN LEFT INTO VOSLOCIPUS TAXI RANK, OFFLOAD AND REJOIN N3 NORTH. JOIN M11 NORTH TO PASSING VOLKRUST AND JOIN R3 NORTH AND TURN LEFT INTO VOSLOCIPUS TAXI RANK, OFFLOAD AND REJOIN N3 NORTH. JOIN M11 NORTH TO PASSING VOLKRUST AND JOIN R3 NORTH AND TURN LEFT INTO VOSLOCIPUS TAXI RANK, OFFLOAD AND REJOIN N3 NORTH. JOIN M11 NORTH TO PASSING VOLKRUST AND JOIN R3 NORTH AND TURN LEFT INTO VOSLOCIPUS TAXI RANK, OFFLOAD AND REJOIN N3 NORTH. JOIN M11 NORTH TO AND TAXI RANK, OFFLOAD AND LOAD RETURN TO DEVILLIERS STREET AND TURN LEFT INTO WANDERERS STREET, PARE TAXI RANK USING THE SAME ROUTE.  2.206YH220FP10051913 - ULUNDI TO NICANDLA FROM ULUNDIP PLAZA TAXI RANK, USIN PRINCESS MAGOGO CROAD AND JOIN R66 SOUTH AND JOIN R68 NORTH. TURN LEFT INTO NICANDLA ROUTE.  2.206YH2206YH00051915 - ULUNDIT TO NOUTHU VIA BABANANGO FROM ULUNDIP PLAZA TAXI RANK USIN PRINCESS MAGOGO CROAD AND JOIN R66 SOUTH AND JOIN R68 TO BABANANGO, OFF-LOAD AT BABANAT TAXI RANK. PROCEED ALONG R68 TO NOUTHU TAXI RANK, OFF-LOAD AND LOAD. RETURN BACK TO ULUNDIP PLAZA TAXI RANK USING THE SAME ROUTE.  3.210 KZPRERCEZ797303 - ULUNDIT TO MASEDLANA (LOCAL) FROM ULUNDIP PLAZA TAXI RANK USIN RHE SAME ROUTE.  4.211 KZPRERCEZ797303 - ULUNDIT TO MASEDLANA (LOCAL) FROM ULUNDIP PLAZA TAXI RANK USIN RHE RESERVE LOADING AND OLOADING AND OTELOADING AND THE ROAD STRAIGHT AND PASS MAGORD ON THE RESERVE LOADING		PROCEED ALONG THE ROAD INTO VRYHEID AND JOIN CHURCH STREET IN	TO VRYE	IEID PLAZA TAXI RANK, OFF-LOAD AND LOAD. PROCEED TO
TO NONGOMA, OFF-LOAD AND LOAD. RETURN TO ULUNDI PLAZA TAXI RANK USING THE SAME ROUTE.  2206YH2209QU10051910 - ULUNDI TO MANDINI FROM ULUNDI PLAZA TAXI RANK JOIN PRINCESS MAGOGO ROAD AND JOIN R66, PROCEED UNTIL JOINING R102 AND TURN RIGHT PASSING GINGINDLOVU, TURN RIGHT INTO MANDINI ROAD AND PROCEED TO MANDINI PLAZA TAXI RANK. RETURN TO ULUNDI PLAZA TAXI RANK USING SAME ROUTE.  2206YH11008Z10051912 - ULUNDI TO JOHANNESBURG FROM ULUNDI PLAZA TAXI RANK JOIN PRINCESS MAGOGO ROAD AND JOIN R66 SOUTH, PROCEED AND JOIN R34 NORTH, JOIN N11 NORTH TO PASSING VOLKRUST AND JOIN NS NORTH AND TURN LETF INTO VOSLOGRUS TAXI RANK, OFF-LOAD AND REJOIN NS NORTH. JOIN N11 NORTH TO RESSING VOLKRUST AND JOIN NS NORTH AND TURN LEFT INTO VOSLOGRUS TAXI RANK, OFF-LOAD AND REJOIN NS NORTH. JOIN N11 NORTH TAXI RANK, OFF-LOAD AND LOAD. RETURN TO ULUNDI PLAZA TAXI RANK USING THE SAME ROUTE.  2206YH2207EP10051913 - ULUNDI TO NKANDLA FROM ULUNDI PLAZA TAXI RANK JOIN PRINCESS MAGOGO ROAD AND JOIN R66 SOUTH AND JOIN R68 NORTH. TURN LEFT INTO NKANDLA RO PROCEED TO NKANDLA TAXI RANK, OFF-LOAD AND LOAD. RETURN TO ULUNDI PLAZA TAXI RANK USING THE SAME ROUTE.  12.9 2206YH220FYH0051915 - ULUNDI TO NOUTHU VIA BABANANGO FROM ULUNDI PLAZA TAXI RANK JOIN PRINCESS MAGOGO ROAD AND JOIN R66 SOUTH AND JOIN R68 NORTH. TURN LEFT INTO NKANDLA RO PROCEED TO NKANDLA TAXI RANK JOIN PRINCESS MAGOGO ROAD AND JOIN R66 SOUTH AND JOIN R68 TO BABANANGO. OFF-LOAD AT BABANA TAXI RANK. PROCEED ALONG R68 TO NOUTHU VIA BABANANGO  12.10  2206YH2206YH00051915 - ULUNDI TO MOUTHU VIA BABANANGO FROM ULUNDI PLAZA TAXI RANK JOIN PRINCESS MAGOGO ROAD AND JOIN R66 SOUTH AND JOIN R68 TO BABANANGO. OFF-LOAD AT BABANA TAXI RANK. PROCEED ALONG R68 TO NOUTHU TAXI RANK, OFF-LOAD AND LOAD. RETURN BACK TO ULUNDI PLAZA TAXI RANK USING THE SX MOUTHU TAXI RANK, OFF-LOAD AND LOAD. RETURN BACK TO ULUNDI PLAZA TAXI RANK USING THE SX MOUTHU TAXI RANK, OFF-LOAD AND LOAD. RETURN BACK TO ULUNDI PLAZA TAXI RANK USING THE SX MOUTHU TAXI RANK USING THE SX MOUTHU TAXI RANK USING THE SX MOUTHU TAXI RANK US	12.5	2206YH22076I10051908 - ULUNDI TO NONGOMA		
12.6 2206YH2209QU10051910 - ULUNDI TO MANDINI FROM ULUNDI PLAZA TAXI RANK JOIN PRINCESS MAGOGO ROAD AND JOIN R66, PROCEED UNTIL JOINING R102 AND TURN RIGHT PASSING GINGINDLOVU, TURN RIGHT INTO MANDINI ROAD AND PROCEED TO MANDINI PLAZA TAXI RANK. RETURN TO ULUNDI PLAZA TAXI RANK USING SAME ROUTE.  12.7 2206YH11008Z10051912 - ULUNDI TO JOHANNESBURG FROM ULUNDI PLAZA TAXI RANK JOIN PRINCESS MAGOGO ROAD AND JOIN R66 SOUTH, PROCEED AND JOIN R34 NORTH, JOIN N11 NORTH TO PASSING VOLKRUST AND JOIN N8 NORTH AND TURN LEFT INTO VOSLOGRUS TAXI RANK, OFFLOAD AND REJOIN N8 NORTH, JOIN M11 NORTH TO PASSING VOLKRUST AND JOIN N8 NORTH AND TURN LEFT INTO VOSLOGRUS TAXI RANK, OFFLOAD AND REJOIN N8 NORTH. JOIN M11 NORTH TO FAST SUMMEN, OFFLOAD AND LOAD. RETURN TO ULUNDI PLAZA TAXI RANK USING THE SAME ROUTE.  12.8 2206YH2207EP10051913 - ULUNDI TO NKANDLA FROM ULUNDI PLAZA TAXI RANK AND JOIN R68 SOUTH AND JOIN R68 NORTH. TURN LEFT INTO NKANDLA RO PROCEED TO NKANDLA TAXI RANK, OFFLOAD AND LOAD. RETURN TO ULUNDI PLAZA TAXI RANK USING THE SAME ROUTE.  12.9 2206YH2209YH00051915 - ULUNDI TO NOUTHU VIA BABANANGO FROM ULUNDI PLAZA TAXI RANK JOIN PRINCESS MAGOGO ROAD AND JOIN R66 SOUTH AND JOIN R68 TO BABANANGO, OFF-LOAD AT BABANA TAXI RANK. PROCEED ALONG R88 TO NOUTHU TAXI RANK, OFF-LOAD AND LOAD. RETURN TO ULUNDI PLAZA TAXI RANK USING THE SAME ROUTE.  12.10 KZPRENCZY97030 - ULUNDI TO MABEDIANA (LOCAL) FROM ULUNDI PLAZA TAXI RANK TURN RIGHT TO JOIN PRINCESS MAGOGO CROSS KING DINIZULU GO STRAIGHT AND TURN LEFT WITH INKO: GUMEDO STREET WHICH BECOMES UMKHOLUTISHANE STREET AND TURN TO JOIN P734 ROAD TO NDLOVANE HIGH SCHOOL ROAD GO STRAIGHT AND TURN LEFT WITH INKO: GUMEDO STREET WHICH BECOMES UMKHOLUTISHANE STREET AND TURN TO JOIN P734 ROAD TO NDLOVANE HIGH SCHOOL ROAD GO STRAIGHT AND PASS MAGOHINGA HIGH SCHOOL TURN RIGHT TO MKING SHIP SAME ROUTE.  12.11 KZPRERCZY97079 - ULUNDI TO MABEDIANA (LOCAL) FROM ULUNDI PLAZA TAXI RANK TURN RIGHT TO JOIN PRINCESS MAGOGO CROSS KING DINIZULU STRAIGHT AND THAR SCHOOL AND BACK TO JOIN RIGHT TO JOIN PRINCESS				
SAME ROUTE.  12.7  2206YH11008Z10051912 - ULUNDI TO JOHANNESBURG  FROM ULUNDI PLAZA TAXI RANK JOIN PRINCESS MAGGGO ROAD AND JOIN R66 SOUTH, PROCEED AND JOIN R34 NORTH, JOIN N11 NORTH TO PASSING VOLKRUST AND JOIN N8 NORTH AND TURN LEFT INTO VOSLOGRUS TAXI RANK, OFFLOAD AND REJOIN N3 NORTH. JOIN N11 NORTH TO REST TURNING INTO RISSIK STREET PROCEED AND TURN RIGHT INTO DEVILLIERS STREET AND TURN LEFT INTO WANDERRRS STREET, PAF TAXI RANK, OFFLOAD AND LOAD. RETURN TO ULUNDI PLAZA TAXI RANK USING THE SAME ROUTE.  12.8  2206YH220FYED051913 - ULUNDI TO NKANDLA  FROM ULUNDI PLAZA TAXI RANK JOIN PRINCESS MAGGGO ROAD AND JOIN R66 SOUTH AND JOIN R68 NORTH. TURN LEFT INTO NKANDLA RO PROCEED TO NKANDLA TAXI RANK, OFFLOAD AND LOAD. RETURN TO ULUNDI PLAZA TAXI RANK USING THE SAME ROUTE.  12.9  2206YH220FYH200FYH0051913 - ULUNDI TO NQUTHU VIA BABANANGO  FROM ULUNDI PLAZA TAXI RANK JOIN PRINCESS MAGGGO ROAD AND JOIN R66 SOUTH AND JOIN R68 NORTH. TURN LEFT INTO NKANDLA RO PROCEED TO NKANDLA TAXI RANK, OFF-LOAD AND LOAD. RETURN TO ULUNDI PLAZA TAXI RANK USING THE SAME ROUTE.  12.9  2206YH2206YH0051915 - ULUNDI TO NQUTHU VIA BABANANGO  FROM ULUNDI PLAZA TAXI RANK JOIN PRINCESS MAGGGO ROAD AND JOIN R66 SOUTH AND JOIN R68 TO BABANANGO, OFF-LOAD AT BABANA TAXI RANK, PROCEED ALONG R68 TO NQUTHU TAXI RANK, OFF-LOAD AND LOAD. RETURN BACK TO ULUNDI PLAZA TAXI RANK USING THE SAME ROUTE.  12.10  KZPRERC2797030 - ULUNDI TO MABEDLANA (LOCAL)  FROM ULUNDI PLAZA TAXI RANK TURN RIGHT TO JOIN PRINCESS MAGCGO CROSS KING DINIZULU GO STRAIGHT AND TURN LEFT WITH INKO GUMEDO STREET WHICH BECOMES UNKNULUTEHAND AND TURN BACK TO ULUNDI PLAZA TAXI RANK USING THE SAME ROUTE.  12.11  KZPRERC2797079 - ULUNDI TO MKHAZANA (LOCAL)  FROM ULUNDI PLAZA TAXI RANK TURN RIGHT TO JOIN PRINCESS MAGGGO CROSS KING DINIZULU STRAIGHT TO MKHAZANE LOADING AND OTFICADING AND OTFICADING AND THE ROAD STRAIGHT AND PASS MACHINGA HIGH SCHOOL TURN RIGHT TO JOIN KING DINIZULU STREET, TURN LEFT TO JOIN KING DINIZULU STREET, TURN LEFT TO JOIN RIGH TO JOIN PRINCESS MAGGGO OND TURN RIGHT	12.6	· · · · · · · · · · · · · · · · · · ·		* *
12.7 2206YH11008Z10051912 - ULUNDI TO JOHANNESBURG FROM ULUNDI PLAZA TAXI RANK JOIN PRINCESS MAGGGO ROAD AND JOIN R66 SOUTH, PROCEED AND JOIN R34 NORTH, JOIN N11 NORTH TO PASSING VOLKRUST AND JOIN N3 NORTH AND TURN LEFT INTO VOSLOORUS TAXI RANK, OFFLOAD AND REJOIN N3 NORTH, JOIN N11 NORTH EAST TURNING INTO RISSIK STREET PROCEED AND TURN RIGHT INTO DEVILLIERS STREET AND TURN LEFT INTO WANDERERS STREET, PASTAXI RANK, OFFLOAD AND LOAD. RETURN TO ULUNDI PLAZA TAXI RANK USING THE SAME ROUTE.  12.8 2206YH220FYH220FYH0051913 - ULUNDI TO INKANDLA FROM ULUNDI PLAZA TAXI RANK JOIN PRINCESS MAGGGO ROAD AND JOIN R66 SOUTH AND JOIN R68 NORTH. TURN LEFT INTO NKANDLA RO PROCEED TO NKANDLA TAXI RANK, OFF-LOAD AND LOAD. RETURN TO ULUNDI PLAZA TAXI RANK USING THE SAME ROUTE.  12.9 2206YH2206YH00051915 - ULUNDI TO NGUTHU VIA BABANANGO FROM ULUNDI PLAZA TAXI RANK JOIN PRINCESS MAGGGO ROAD AND JOIN R66 SOUTH AND JOIN R68 TO BABANANGO, OFF-LOAD AT BABANA TAXI RANK. PROCEED ALONG R68 TO NQUTHU TAXI RANK, OFF-LOAD AND LOAD. RETURN BACK TO ULUNDI PLAZA TAXI RANK USING THE SAME ROUTE.  12.10  KZPRERC2797030 - ULUNDI TO MABEDLANA (LOCAL) FROM ULUNDI PLAZA TAXI RANK TURN RIGHT TO JOIN PRINCESS MAGGGO CROSS KING DINIZULU GO STRAIGHT AND TURN LEFT WITH INKO GUMEDE STREET WHICH BECOMES UMKHULUTSHANE STREET AND TURN TO JOIN P734 ROAD TO NDLOVANE HIGH SCHOOL ROAD GO STRAI LOADING AND OFF-LOADING ALONG THE ROAD. TURN RIGHT TO THE RESERVOIR TANKS TOWARDS MILLAHLANE RESERVE LOADING AND OLOADING ALONG THE ROAD AND TURN BACK TO ULUNDI PLAZA TAXI RANK TURN RIGHT TO JOIN PRINCESS MAGGGO CROSS KING DINIZULU STRAIGHT TO MKHAZANA (LOCAL) FROM ULUNDI PLAZA TAXI RANK TURN RIGHT TO JOIN PRINCESS MAGGGO CROSS KING DINIZULU STRAIGHT TO MKHAZANE LOADING AND OLOADING ALONG THE ROAD AND TURN BACK TO ULUNDI PLAZA TAXI RANK SURN THE ROAD. TURN RIGHT TO WORN PRINCESS MAGGGO CROSS KING DINIZULU STRAIGHT TO MKHAZANA (LOCAL) FROM ULUNDI PLAZA TAXI RANK TURN RIGHT TO JOIN PRINCESS MAGGGO AND TURN BECT TO JOIN KING DINIZULU STREET, TURN LEFT TO JOIN KING SHAKA STREET,		GINGINDLOVU, TURN RIGHT INTO MANDINI ROAD AND PROCEED TO MANDI		
PASSING VOLKRUST AND JOIN NS NORTH AND TURN LEFT INTO VOSLOORUS TAXI RANK, OFFLOAD AND REJOIN NS NORTH. JOIN MI NORTH EAST TURNING INTO RISKS STREET RAND TURN LEFT INTO WANDERERS STREET, PAF TAXI RANK, OFF-LOAD AND LOAD. RETURN TO ULUNDI PLAZA TAXI RANK USING THE SAME ROUTE.  12.8 2206YH2207EP10051913 - ULUNDI TO NKANDLA  FROM ULUNDI PLAZA TAXI RANK JOIN PRINCESS MAGOGO ROAD AND JOIN R66 SOUTH AND JOIN R68 NORTH. TURN LEFT INTO NKANDLA RO PROCEED TO NKANDLA TAXI RANK JOIN PRINCESS MAGOGO ROAD AND JOIN R66 SOUTH AND JOIN R68 NORTH. TURN LEFT INTO NKANDLA RO PROCEED TO NKANDLA TAXI RANK, OFF-LOAD AND LOAD. RETURN TO ULUNDI PLAZA TAXI RANK USING THE SAME ROUTE.  12.9 2206YH2206YH00051915 - ULUNDI TO NQUTHU VIA BABANANGO  FROM ULUNDI PLAZA TAXI RANK JOIN PRINCESS MAGOGO ROAD AND JOIN R66 SOUTH AND JOIN R68 TO BABANANGO, OFF-LOAD AT BABANA TAXI RANK. PROCEED ALONG R68 TO NQUTHU TAXI RANK, OFF-LOAD AND LOAD. RETURN BACK TO ULUNDI PLAZA TAXI RANK USING THE SAME ROUTE.  12.10 KZPRERC2797030 - ULUNDI TO MABEDLANA (LOCAL)  FROM ULUNDI PLAZA TAXI RANK TURN RIGHT TO JOIN PRINCESS MAGOGO CROSS KING DINIZULU GO STRAIGHT AND TURN LEFT WITH INKOS GUMEDE STREET WHICH BECOMES UMKHULUTSHANE STREET AND TURN TO JOIN PTS'4 ROAD TO NDLOVANE HIGH SCHOOL ROAD.GO STRAID LOADING AND OFF-LOADING ALONG THE ROAD AND TURN BACK TO ULUNDI PLAZA TAXI RANK TURN RIGHT TO THE RESERVE WITH RESERVE MAD TO NDLOVANE HIGH SCHOOL ROAD.GO STRAID OFF-LOADING ALONG THE ROAD STRAIGHT AND PASS MAGOGO CROSS KING DINIZULU STRAIGHT TO MKHAZANE LOADING AND OFF-LOADING AND THE ROAD STRAIGHT AND PASS MAGOGO STRAID RIGHT TO TURN BACK TO ULUNDI PLAZA TAXI RANK USING THE SAME ROUTE.  12.11 KZPRERC2797128 - ULUNDI TO MKHAZANA (LOCAL)  FROM ULUNDI PLAZA TAXI RANK TURN RIGHT TO JOIN PRINCESS MAGOGO CROSS KING DINIZULU STRAIGHT TO MKHAZANE LOADING AND OFF-LOADING AND	12.7			
FROM ULUNDI PLAZA TAXI RANK JOIN PRINCESS MAGOGO ROAD AND JOIN R66 SOUTH AND JOIN R68 NORTH. TURN LEFT INTO NKANDLA RO PROCEED TO NKANDLA TAXI RANK, OFF-LOAD AND LOAD. RETURN TO ULUNDI PLAZA TAXI RANK USING THE SAME ROUTE.  12.9  2206YH2206YH00051915 - ULUNDI TO NQUTHU VIA BABANANGO  FROM ULUNDI PLAZA TAXI RANK JOIN PRINCESS MAGOGO ROAD AND JOIN R66 SOUTH AND JOIN R68 TO BABANANGO, OFF-LOAD AT BABANA TAXI RANK. PROCEED ALONG R68 TO NQUTHU TAXI RANK, OFF-LOAD AND LOAD. RETURN BACK TO ULUNDI PLAZA TAXI RANK USING THE SAME ROUTE.  12.10  KZPRERC2797030 - ULUNDI TO MABEDLANA (LOCAL) FROM ULUNDI PLAZA TAXI RANK TURN RIGHT TO JOIN PRINCESS MAGOGO CROSS KING DINIZULU GO STRAIGHT AND TURN LEFT WITH INKO GUMEDE STREET WHICH BECOMES UMKHULUTSHANE STREET AND TURN TO JOIN P734 ROAD TO NDLOVANE HIGH SCHOOL ROAD GO STRAI LOADING AND OFFLOADING ALONG THE ROAD AND TURN BACK TO ULUNDI PLAZA TAXI RANK URN RIGHT TO JOIN PRINCESS MAGOGO CROSS KING DINIZULU STRAIGHT TO MKHAZANE LOADING AND OFFLOADING ALONG THE ROAD STRAIGHT AND PASS MAQHINGA HIGH SCHOOL TURN RIGHT TOWARDS GODLUMKHONTO PRIMARY SCHOOL AND BACK TOWARDS WHITE UMFOLOZI BRIDGE TOWARDS KWAMJIBHA RESERVE AND TURN BACK TO ULUNDI PLAZA TAXI RANK USING THE SAME ROUTE.  12.12  KZPRERC2797128 - ULUNDI TO UNIT A (LOCAL) FROM ULUNDI PLAZA TAXI RANK TURN RIGHT TO JOIN PRINCESS MAGOGO AND TURN LEFT TO JOIN KING DINIZULU STREET, TURN LEFT TO MAYAMANA ROAD TURN LEFT TO JOIN MFOLOZI STREET AND TURN BACK TO ULUNDI PLAZA TAXI RANK USING THE SAME ROUTE.  12.13  KZPRERC2797177 - ULUNDI TO UNIT C & D (LOCAL) FROM ULUNDI PLAZA TAXI RANK TURN RIGHT TO JOIN PRINCESS MAGOGO STREET AND TURN LEFT TO JOIN KING SWALKA STREET PROCEED PASS UNIT C LOADING AND OFF LOADING ALONG THE ROAD TURN RIGHT TO JOIN KING SHAKA STREET PROCEED PASS UNIT C LOADING AND OFF LOADING ALONG THE ROAD PLAZA TAXI RAN		PASSING VOLKRUST AND JOIN N3 NORTH AND TURN LEFT INTO VOSLOORU EAST TURNING INTO RISSIK STREET PROCEED AND TURN RIGHT INTO DEV	JS TAXI /ILLIERS	RANK, OFFLOAD AND REJOIN N3 NORTH. JOIN M1 NORTH INTO M2 STREET AND TURN LEFT INTO WANDERERS STREET, PARK CITY
PROCEED TO NKANDLA TAXI RANK, OFF-LOAD AND LOAD. RETURN TO ULUNDI PLAZA TAXI RANK USING THE SAME ROUTE.  2206YH2206YH00051915 - ULUNDI TO NQUTHU VIA BABANANGO FROM ULUNDI PLAZA TAXI RANK JOIN PRINCESS MAGOGO ROAD AND JOIN R66 SOUTH AND JOIN R68 TO BABANANGO, OFF-LOAD AT BABANA TAXI RANK. PROCEED ALONG R68 TO NQUTHU TAXI RANK, OFF-LOAD AND LOAD. RETURN BACK TO ULUNDI PLAZA TAXI RANK USING THE SAME ROUTE.  2710  2720  2721  2721  2721  2721  2721  2722  2722  2723  2724  2724  2724  2726  2726  2726  2726  2726  2727	12.8	2206YH2207EP10051913 - ULUNDI TO NKANDLA		
FROM ULUNDI PLAZA TAXI RANK JOIN PRINCESS MAGOGO ROAD AND JOIN R66 SOUTH AND JOIN R68 TO BABANANGO, OFF-LOAD AT BABANA TAXI RANK. PROCEED ALONG R68 TO NQUTHU TAXI RANK, OFF-LOAD AND LOAD. RETURN BACK TO ULUNDI PLAZA TAXI RANK USING THE SYROUTE.  12.10  KZPRERC2797030 - ULUNDI TO MABEDLANA (LOCAL) FROM ULUNDI PLAZA TAXI RANK TURN RIGHT TO JOIN PRINCESS MAGOGO CROSS KING DINIZULU GO STRAIGHT AND TURN LEFT WITH INKOS GUMEDE STREET WHICH BECOMES UMKHULUTSHANE STREET AND TURN TO JOIN P734 ROAD TO NDLOVANE HIGH SCHOOL ROAD.GO STRAI LOADING AND OFFLOADING ALONG THE ROAD, TURN RIGHT ON THE RESERVOIR TANKS TOWARDS MHLAHLANE RESERVE LOADING AND OFFLOADING ALONG THE ROAD AND TURN BACK TO ULUNDI PLAZA TAXI RANK HIGH SCHOOL TURN BACK TO WARDS MALATIAN TO MKHAZANA (LOCAL) FROM ULUNDI PLAZA TAXI RANK TURN RIGHT TO JOIN PRINCESS MAGOGO CROSS KING DINIZULU STRAIGHT TO MKHAZANE LOADING AND O LOADING ALONG THE ROAD STRAIGHT AND PASS MAQHINGA HIGH SCHOOL TURN RIGHT TOWARDS GODLUMKHONTO PRIMARY SCHOOL AND BACK TOWARDS WHITE UMFOLOZI BRIDGE TOWARDS KWAMJIBHA RESERVE AND TURN BACK TO ULUNDI PLAZA TAXI RANK USING THE SAME ROUTE.  12.12  KZPRERC2797128 - ULUNDI TO UNIT A (LOCAL) FROM ULUNDI PLAZA TAXI RANK TURN RIGHT TO JOIN PRINCESS MAGOGO AND TURN LEFT TO JOIN KING DINIZULU STREET, TURN LEFT TO JOIN MYAMANA ROAD TURN LEFT TO JOIN MFOLOZI STREET AND TURN BACK TO ULUNDI PLAZA TAXI RANK USING THE SAME ROUTE.  12.13  KZPRERC2797177 - ULUNDI TO UNIT C & D (LOCAL) FROM ULUNDI PLAZA TAXI RANK TURN RIGHT TO JOIN PRINCESS MAGOGO STREET AND TURN LEFT TOIN KING ZWELITHINI STREET PROCEE PASS UNIT C LOADING AND OFF LOADING ALONG THE ROAD TURN RIGHT TO JOIN KING SHAKA STREE SECTION D AND TURN LEFT TO JOIN RIGHT TO JOIN ROBORS MADIOE STREET PROCEEDING TO EMTHONJANENI STREET LOADING AND OFF LOADING ALONG THE ROAD. TURN RIGHT TO JOIN FINDESS MAGOGO AND TURN RIGHT TO JOIN RIGH TO JOIN FINDESS MAGOGO AND TURN RIGHT TO JOIN KING DINIZULU ROAD LOADING AND OFF LOADING ALONG THE ROAD, PASS MAHLABATHINI PRIMARY SCHOOL TURN RIGHT TO JOIN RIGHT TO JOIN RIOGHT		FROM ULUNDI PLAZA TAXI RANK JOIN PRINCESS MAGOGO ROAD AND JOIN PROCEED TO NKANDLA TAXI RANK, OFF-LOAD AND LOAD. RETURN TO ULU	R66 SO JNDI PLA	UTH AND JOIN R68 NORTH. TURN LEFT INTO NKANDLA ROAD AND IZA TAXI RANK USING THE SAME ROUTE.
TAXI RANK. PROCEED ALONG R68 TO NQUTHU TAXI RANK, OFF-LOAD AND LOAD. RETURN BACK TO ULUNDI PLAZA TAXI RANK USING THE SAR ROUTE.  12.10 KZPRERC2797030 - ULUNDI TO MABEDLANA (LOCAL) FROM ULUNDI PLAZA TAXI RANK TURN RIGHT TO JOIN PRINCESS MAGOGO CROSS KING DINIZULU GO STRAIGHT AND TURN LEFT WITH INKOS GUMEDE STREET WHICH BECOMES UMKHULUTSHANE STREET AND TURN TO JOIN P734 ROAD TO NDLOVANE HIGH SCHOOL ROAD.GO STRAIL LOADING AND OFFLOADING ALONG THE ROAD, TURN RIGHT ON THE RESERVOIR TANKS TOWARDS MHLAHLANE RESERVE LOADING AND OFFLOADING ALONG THE ROAD. TURN RIGHT ON THE RESERVOIR TANKS TOWARDS MHLAHLANE RESERVE LOADING AND OFFLOADING ALONG THE ROAD AND TURN BACK TO ULUNDI PLAZA TAXI RANK USING THE SAME ROUTE.  12.11 KZPRERC2797079 - ULUNDI TO MKHAZANA (LOCAL) FROM ULUNDI PLAZA TAXI RANK TURN RIGHT TO JOIN PRINCESS MAGOGO CROSS KING DINIZULU STRAIGHT TO MKHAZANE LOADING AND OLOADING ALONG THE ROAD STRAIGHT AND PASS MAQHINGA HIGH SCHOOL TURN RIGHT TOWARDS GODLUMKHONTO PRIMARY SCHOOL AND BACK TOWARDS WHITE UMFOLOZI BRIDGE TOWARDS KWAMJIBHA RESERVE AND TURN BACK TO ULUNDI PLAZA TAXI RANK USING THE SAME ROUTE.  12.12 KZPRERC2797128 - ULUNDI TO UNIT A (LOCAL) FROM ULUNDI PLAZA TAXI RANK TURN RIGHT TO JOIN PRINCESS MAGOGO AND TURN LEFT TO JOIN KING DINIZULU STREET, TURN LEFT TO JOIN MYAMANA ROAD TURN LEFT TO JOIN MFOLOZI STREET AND TURN BACK TO ULUNDI PLAZA TAXI RANK USING THE SAME ROUTE.  12.13 KZPRERC2797177 - ULUNDI TO UNIT C & D (LOCAL) FROM ULUNDI PLAZA TAXI RANK TURN RIGHT TO JOIN PRINCESS MAGOGO STREET AND TURN LEFT JOIN KING ZWELITHINI STREET PROCEE PASS UNIT C LOADING AND OFF LOADING ALONG THE ROAD PASS, PRINCE DABULAMANZI SCHOOL TURN RIGHT TO JOIN KING SHAKA STREE SECTION D AND TURN LEFT TO JOIN OR. DENNIS MADIDE STREET PROCEEDING TO EMTHONJANENI STREET LOADING AND OFF LOADING ALONG THE ROAD TURN BACK TO ULUNDI PLAZA TAXI FOLDING AND OFF LOADING AND FILOADING AND OFF LOADING AND FILOADING AND OFF LOADING ALONG THE ROAD. TURN BACK TO ULUNDI PLAZA TAXI FOLDING ALONG THE ROAD. PASS MAHLABATHINI PRIMARY SCHOOL TURN RI	12.9	2206YH2206YH00051915 - ULUNDI TO NQUTHU VIA BABANANGO		
FROM ULUNDI PLAZA TAXI RANK TURN RIGHT TO JÓIN PRINCESS MAGOGO CROSS KING DINIZULU GO STRAIGHT AND TURN LEFT WITH INKOS GUMEDE STREET WHICH BECOMES UMKHULUTSHANE STREET AND TURN TO JOIN P734 ROAD TO NDLOVANE HIGH SCHOOL ROAD.GO STRAI LOADING AND OFFLOADING ALONG THE ROAD, TURN RIGHT ON THE RESERVOIR TANKS TOWARDS MHLAHLANE RESERVE LOADING AND OFFLOADING ALONG THE ROAD AND TURN BACK TO ULUNDI PLAZA TAXI RANK USING THE SAME ROUTE.  12.11 KZPRERC2797079 - ULUNDI TO MKHAZANA (LOCAL) FROM ULUNDI PLAZA TAXI RANK TURN RIGHT TO JOIN PRINCESS MAGOGO CROSS KING DINIZULU STRAIGHT TO MKHAZANE LOADING AND O LOADING ALONG THE ROAD STRAIGHT AND PASS MACHINGA HIGH SCHOOL TURN RIGHT TOWARDS GODLUMKHONTO PRIMARY SCHOOL AND BACK TOWARDS WHITE UMFOLOZI BRIDGE TOWARDS KWAMJIBHA RESERVE AND TURN BACK TO ULUNDI PLAZA TAXI RANK USING THE SAME ROUTE.  12.12 KZPRERC2797128 - ULUNDI TO UNIT A (LOCAL) FROM ULUNDI PLAZA TAXI RANK TURN RIGHT TO JOIN PRINCESS MAGOGO AND TURN LEFT TO JOIN KING DINIZULU STREET, TURN LEFT TO JOIN MYAMANA ROAD TURN LEFT TO JOIN MFOLOZI STREET AND TURN BACK TO ULUNDI PLAZA TAXI RANK USING THE SAME ROUTE.  12.13 KZPRERC2797177 - ULUNDI TO UNIT C & D (LOCAL) FROM ULUNDI PLAZA TAXI RANK TURN RIGHT TO JOIN PRINCESS MAGOGO STREET AND TURN LEFT JOIN KING ZWELITHINI STREET PROCEE PASS UNIT C LOADING AND OFF LOADING ALONG THE ROAD PASS, PRINCE DABULAMANZI SCHOOL TURN RIGHT TO JOIN KING SHAKA STREE SECTION D AND TURN LEFT TO JOIN BR. DENNIS MADIDE STREET PROCEEDING TO EMTHONJANENI STREET LOADING AND OFF LOADING ALD THE ROAD TURN RIGHT TO JOIN FIND BACK TO ULUNDI PLAZA TAXI RANK TURN RIGHT TO JOIN PRINCESS MAGOGO AND TURN RIGHT TO JOIN KING DINIZULU ROAD LOADING AND FILAZA TAXI FROM ULUNDI PLAZA TAXI RANK TURN RIGHT TO JOIN PRINCESS MAGOGO AND TURN RIGHT TO JOIN KING DINIZULU ROAD LOADING AND FILAZA TAXI FROM ULUNDI PLAZA TAXI RANK TURN RIGHT TO JOIN PRINCESS MAGOGO AND TURN RIGHT TO JOIN KING DINIZULU ROAD LOADING AND OFF LOADING ALONG THE ROAD LOADING AND OFF LOADING AND OFF LOADING AND OFF LOADING AND OFF LOADING AND OF		TAXI RANK. PROCEED ALONG R68 TO NQUTHU TAXI RANK, OFF-LOAD AND		
FROM ULUNDI PLAZA TAXI RANK TURN RIGHT TO JOIN PRINCESS MAGOGO CROSS KING DINIZULU STRAIGHT TO MKHAZANE LOADING AND O LOADING ALONG THE ROAD STRAIGHT AND PASS MAQHINGA HIGH SCHOOL TURN RIGHT TOWARDS GODLUMKHONTO PRIMARY SCHOOL AND BACK TOWARDS WHITE UMFOLOZI BRIDGE TOWARDS KWAMJIBHA RESERVE AND TURN BACK TO ULUNDI PLAZA TAXI RANK USING THE SAME ROUTE.  12.12 KZPRERC2797128 - ULUNDI TO UNIT A (LOCAL) FROM ULUNDI PLAZA TAXI RANK TURN RIGHT TO JOIN PRINCESS MAGOGO AND TURN LEFT TO JOIN KING DINIZULU STREET, TURN LEFT TO JMMYAMANA ROAD TURN LEFT TO JOIN MFOLOZI STREET AND TURN BACK TO ULUNDI PLAZA TAXI RANK USING THE SAME ROUTE.  12.13 KZPRERC2797177 - ULUNDI TO UNIT C & D (LOCAL) FROM ULUNDI PLAZA TAXI RANK TURN RIGHT TO JOIN PRINCESS MAGOGO STREET AND TURN LEFT JOIN KING ZWELITHINI STREET PROCEE PASS UNIT C LOADING AND OFF LOADING ALONG THE ROAD PASS, PRINCE DABULAMANZI SCHOOL TURN RIGHT TO JOIN KING SHAKA STREE SECTION D AND TURN LEFT TO JOIN DR. DENNIS MADIDE STREET PROCEEDING TO EMTHONJANENI STREET LOADING AND OFF LOADING ALONG THE ROAD TURN RIGHT TO JON F.T MDLALOSE STREET LOADING AND OFF LOADING ALONG THE ROAD TURN BACK TO ULUNDI PLAZA TAXI FUSING THE SAME ROUTE.  12.14 KZPRERC2797226 - ULUNDI TO MASHONA (LOCAL) FROM ULUNDI PLAZA TAXI RANK TURN RIGHT TO JOIN PRINCESS MAGOGO AND TURN RIGHT TO JOIN KING DINIZULU ROAD LOADING AND OFF LOADING ALONG THE ROAD. PASS MAHLABATHINI PRIMARY SCHOOL TURN RIGHT TO JOIN FIOL LOADING AND OFF LOADING ALONG THE ROAD. PASS MAHLABATHINI PRIMARY SCHOOL TURN RIGHT TO JOIN P702 LOADING AND OFF LOADING ALONG THE ROAD.	12.10	FROM ULUNDI PLAZA TAXI RANK TURN RIGHT TO JÓIN PRINCESS MAGOGO GUMEDE STREET WHICH BECOMES UMKHULUTSHANE STREET AND TURN LOADING AND OFFLOADING ALONG THE ROAD, TURN RIGHT ON THE RESEI	TO JOIN RVOIR T	P734 ROAD TO NDLOVANE HIGH SCHOOL ROAD.GO STRAIGHT, ANKS TOWARDS MHLAHLANE RESERVE LOADING AND
FROM ULUNDI PLAZA TAXI RANK TURN RIGHT TO JOIN PRINCESS MAGOGO AND TURN LEFT TO JOIN KING DINIZULU STREET, TURN LEFT TO JOIN MNYAMANA ROAD TURN LEFT TO JOIN MFOLOZI STREET AND TURN BACK TO ULUNDI PLAZA TAXI RANK USING THE SAME ROUTE.  12.13 KZPRERC2797177 - ULUNDI TO UNIT C & D (LOCAL) FROM ULUNDI PLAZA TAXI RANK TURN RIGHT TO JOIN PRINCESS MAGOGO STREET AND TURN LEFT JOIN KING ZWELITHINI STREET PROCEE PASS UNIT C LOADING AND OFF LOADING ALONG THE ROAD PASS, PRINCE DABULAMANZI SCHOOL TURN RIGHT TO JOIN KING SHAKA STREE SECTION D AND TURN LEFT TO JOIN DR. DENNIS MADIDE STREET PROCEEDING TO EMTHONJANENI STREET LOADING AND OFF LOADING ALD THE ROAD TURN RIGHT TO JON F.T MDLALOSE STREET LOADING AND OFF LOADING ALONG THE ROAD. TURN BACK TO ULUNDI PLAZA TAXI F USING THE SAME ROUTE.  12.14 KZPRERC2797226 - ULUNDI TO MASHONA (LOCAL) FROM ULUNDI PLAZA TAXI RANK TURN RIGHT TO JOIN PRINCESS MAGOGO AND TURN RIGHT TO JOIN KING DINIZULU ROAD LOADING AND OFF LOADING ALONG THE ROAD, PASS MAHLABATHINI PRIMARY SCHOOL TURN RIGHT TO JOIN P702 LOADING AND OFF LOADING ALONG THE RO.	12.11	FROM ULUNDI PLAZA TAXI RANK TURN RIGHT TO JÓIN PRINCESS MAGOGO LOADING ALONG THE ROAD STRAIGHT AND PASS MAQHINGA HIGH SCHOO BACK TOWARDS WHITE UMFOLOZI BRIDGE TOWARDS KWAMJISHA RESERV	L TURN	RIGHT TOWARDS GODLUMKHONTO PRIMARY SCHOOL AND TURN
FROM ULUNDI PLAZA TAXI RANK TURN RIGHT TO JOIN PRINCESS MAGOGO STREET AND TURN LEFT JOIN KING ZWELITHINI STREET PROCEE PASS UNIT C LOADING AND OFF LOADING ALONG THE ROAD PASS, PRINCE DABULAMANZI SCHOOL TURN RIGHT TO JOIN KING SHAKA STREE SECTION D AND TURN LEFT TO JOIN DR. DENNIS MADIDE STREET PROCEEDING TO EMTHONJANENI STREET LOADING AND OFF LOADING ALONG THE ROAD TURN RIGHT TO JON F.T MDLALOSE STREET LOADING AND OFF LOADING ALONG THE ROAD. TURN BACK TO ULUNDI PLAZA TAXI FUSING THE SAME ROUTE.  12.14  KZPRERC2797226 - ULUNDI TO MASHONA (LOCAL) FROM ULUNDI PLAZA TAXI RANK TURN RIGHT TO JOIN PRINCESS MAGOGO AND TURN RIGHT TO JOIN KING DINIZULU ROAD LOADING AND OF LOADING ALONG THE ROAD, PASS MAHLABATHINI PRIMARY SCHOOL TURN RIGHT TO JOIN P702 LOADING AND OFF LOADING ALONG THE ROAD.	12.12	FROM ULUNDI PLAZA TAXI RANK TURN RIGHT TO JOIN PRINCESS MAGOGO		
FROM ULUNDI PLAZA TAXI RANK TURN RIGHT TO JOIN PRINCESS MAGOGO AND TURN RIGHT TO JOIN KING DINIZULU ROAD LOADING AND OF LOADING ALONG THE ROAD, PASS MAHLABATHINI PRIMARY SCHOOL TURN RIGHT TO JOIN P702 LOADING AND OFF LOADING ALONG THE ROAD.	12.13	FROM ULUNDI PLAZA TAXI RANK TURN RIGHT TO JOIN PRINCESS MAGOGO PASS UNIT C LOADING AND OFF LOADING ALONG THE ROAD PASS, PRINCE SECTION D AND TURN LEFT TO JOIN DR. DENNIS MADIDE STREET PROCEE THE ROAD TURN RIGHT TO JON F.T MDLALOSE STREET LOADING AND OFF	DABUL	AMANZI SCHOOL TURN RIGHT TO JOIN KING SHAKA STREET TO EMTHONJANENI STREET LOADING AND OFF LOADING ALONG
THEOREM TO GET HANDOUTHOUTHALAND TO HE MADE TO GEORGE FLAZA TAX HAND CONTROL HOUTE.	12.14	FROM ULUNDI PLAZA TAXI RANK TURN RIĞHT TO JOIN PRINCESS MAGOGO LOADING ALONG THE ROAD, PASS MAHLABATHINI PRIMARY SCHOOL TURN	RIGHT	TO JOIN P702 LOADING AND OFF LOADING ALONG THE ROAD



JLUNDI –PLAZA TAXI RANK USING THE SAME ROUTE.

# **GAZETTE**

LGKZNG43-2023-JAN

**REGION: ALL** 

KZPRERC2797275 - ULUNDI TO NKONJENI (LOCAL)
FROM ULUNDI PLAZA TAXI RANK TURN RIGHT TO JOIN PRINCESS MAGOGO STREET AND TURN RIGHT TO JOIN KING DINIZULU AND TURN LEFT TO
JOIN P244/MAYIWANE-MASHONA JUNCTION TURN RIGHT WITH D1721 TO NKONJENI HOSPITAL LOADING AND OFF LOADING ALONG THE ROAD
PROCEED TO KWAPHINDANGENE RESERVE LOADING AND OFF LOADING ALONG THE ROAD, PROCEED TO KWANGILAZI STORE LOADING AND OFF
LOADING ALONG THE ROAD, PROCEED WITH D1717 TO VEZUNYAWO AND NOMDIYA AND TURN RIGHT WITH P244 BACK TO ULUNDI PLAZA TAXI 12.15 RANK USING THE SAME ROUTE. KZPRERC2797324 - ULUNDI TO NHLAZATSHE (LOCAL)
FROM ULUNDI PLAZA TAXI RANK TURN RIGHT TO JOIN PRINCESS MAGOGO STREET AND TURN RIGHT TO JOIN KING DINIZULU STREET AND TURN
LEFT WITH P244 PROCEED TO MHLAHLANE RESERVE LOADING AND OFF LOADING ALONG THE ROAD, PASS THWASANE HIGH SCHOOL PROCEED TO
NHLAZATSHE RESERVE LOADING AND OFF LOADING ALONG THE ROAD AND TURN BACK TO ULUNDI PLAZA TAXI RANK USING THE SAME ROUTES. 12.16 KZPRERC2797373 - ULUNDI TO XOLO \ LOMO (LOCAL) 12.17 REPRINCE FOR THE TO A COUNTY TO A COUNTY LOOK OF LOOKING LECORD.

FROM ULUNDI PLAZA TAXI RANK TURN RIGHT TO JOIN PRINCESS MAGOGO STREET AND TURN RIGHT TO JOIN KING DINIZULU HIGHWAY AND TURN RIGHT TO JOIN P702 PROCEED AND PASS MASHONA, PASS ST FRANSIS, PASS KWAVUTHELA RESERVE, LOADING AND OFF LOADING ALONG THE ROAD AND PROCEED TO XOLO LOADING AND OFF LOADING ALONG THE ROAD PROCEED TO ISPHIVA RESERVE/LOMO LOADING AND OFF LOADING ALONG THE ROAD PROCEED TO ISPHIVA RESERVE/LOMO LOADING AND OFF LOADING ALONG THE ROAD AND TURN LEFT TO XASANA RESERVE LOADING AND OFF LOADING ALONG THE ROAD AND TURN BACK TO P702 PROCEED TO LOMO RESERVE LOADING AND OFF LOADING ALONG THE ROAD PROCEED TO ISIPHIVA RESERVE LOADING AND OFF LOADING ALONG THE ROAD PROCEED WITH P702 AND PASS LOMO CLINIC LOADING AND OFF LOADING AND OFF LOADING AND OFF LOADING AND OFF LOADING AND OFF LOADING AND OFF LOADING AND PASS MTHUNZIWOXOLO SCHOOL PROCEED WITHP702 LOADING AND OFF LOADING ALONG THE ROAD AND TURN BACK TO ULUNDI PLAZA TAXI RANK USING THE SAME ROUTE 12.18 KZPRERC2797422 - ULUNDI TO NTANDAKUWELA (LOCAL). REPHENCE/9/422 - ULUMI TO NIADAROWEL (LOCAL). THE REMOVED THE REMOVE THE REMOVE TO JOIN KING DINIZULU HIGHWAY, TURN FROM ULUMDI PLAZA TAXI RANK TURN RIGHT TO JOIN PRINCESS MAGOGO STREET AND TURN RIGHT TO JOIN PROCEED TO MANEKWANE RESERVE LOADING AND OFF LOADING ALONG THE ROAD, PROCEED TO MANEKWANE RESERVE LOADING AND OFF LOADING AND KZPRERC2797471 - ULUNDI TO WELA (LOCAL)
FROM ULUNDI-PLAZA TAXI RANK TURN RIGHT TO JOIN PRINCESS MAGOOGO STREET AND TURN RIGHT TO JOIN KING DINIZULU AND TURN RIGHT
WITH P702 AND TURN RIGHT TO WELA RESERVE LOADING AND OFF LOADING ALONG THE ROAD, PASS WELA PRIMARY SCHOOL AND TURN BACK
WITH SAME ROUTE TO ULUNDI-PLAZA TAXI RANK. 12.19 12.20 KZPRERC2797520 - ULUNDI TO ZONDELA (LOCAL) REPHENCE/9/320 - ULUNDI TO ZONDELA (LOCAL) FROM ULUNDI - PLAZA TAXI RANK TURN LEFT TO JOIN PRINCESS MAGOGO AND TURN LEFT TO JOIN KING ZWELITHINI ROAD, AND TURN RIGHT TO JOIN KING MPANDE STREET, PASS KING MAGEBA PUBLIC SCHOOL AND BACK TO ULUNDI -PLAZA TAXI RANK WITH SAME ROUTE. KZPRERC2797569 - ULUNDI TO THOKOZA (LOCAL) FROM ULUNDI – PLAZA TAXI RANK TURN RIGHT TO JOIN PRINCESS MAGOGO STREET, AND TURN LEFT TO JOIN KING DINIZULU, TURN LEFT TO JOIN KING CETSHWAYO HIGHWAY\P700 TURN RIGHT TOWARDS THENGISANGAYE PRIMARY SCHOOL AND PASS THOKOZA STORE LOADING AND OFF 12.21 OADING ALONG THE ROAD PROCEED TO THOKOZA RESERVE AND RETURN BACK WITH SAME ROUTE TO ULUNDI-PLAZA TAXI RANK. KZPRERC2797618 - ULUNDI TO EZIHLABENI (LOCAL) 12.22 RZFHERGZ79/010 - ULDIDI TO EZITIZABENI (LOCAL) FROM ULUNDI-PLAZA TAXI RANK TURN RIGHT TO JOIN PRINCESS MAGOGO STREET AND TURN LEFT TO JOIN KING DINIZULU AND TURN LEFT TO JOIN KING CETSHWAYO\P700 PASS ONDINI MUSEUM TURN LEFT TO NDAYINI AND BACK TO JOIN P700 TOWARDS EZIHLABENI RESERVE AND BACK TO ULUNDI PLAZA TAXI RANK WITH SAME ROUTE ULUNDI FLAZA TAXI HANK WITH SAME ROUTE.

KZPRERC2797667 - ULUNDI TO NHLUNGWANE (LOCAL)
FROM ULUNDI - PLAZA TAXI RANK TURN RIGHT TO JOIN PRINCESS MAGOGO AND TURN LEFT TO JOIN KING CETSHWAYO HIGHWAY \P700 PASS
NQUNQE PRIMARY SCHOOL, PASS MLABA TRIBAL AUTHORITY SCHOOL, TURN LEFT TO NTILINGWE RESERVE LOADING AND OFF LOADING ALONG
THE ROAD AND TURN BACK TO P700 TURN LEFT TO KWATHUTHU, PROCEED TO NKONJANE LOADING AND OFF LOADING HOROG THE ROAD, AND
TURN BACK TO P700, TURN LEFT TO NTABANKULU RESERVE LOADING AND OFF LOADING ALONG THE ROAD. TURN BACK TO P700 PROCEED TO
DINDI RESERVE WITH P700 LOADING AND OFF LOADING ALONG THE ROAD, TURN RIGHT WITH D1702 TO NJOMELWANE RESERVE LOADING AND OFF
LOADING ALONG THE ROAD AND TURN BACK TO P700 PROCEED AND PASS NHLUNGWANE HIGH SCHOOL TURN LEFT TO ZILULWANE RESERVE
LOADING AND OFF LOADING ALONG THE ROAD AND TURN BACK TO P700 PROCEED AND PASS NHLUNGWANE HIGH SCHOOL TURN LEFT TO ZILULWANE RESERVE
LOADING AND OFF LOADING ALONG THE ROAD AND TURN BACK TO P700 TURN RIGHT WITH D1733 TO NOULWANE RESERVE LOADING AND OFF
LOADING ALONG THE ROAD AND BACK TO P700 PROCEED AND TURN LEFT WITH HLUSHWANA PRIMARY SCHOOL TO BHEKIMBAZO RESERVE AND
RACK TO IT INDI-PLAZA TAXI RANK USING THE SAME ROUTE. 12.23 BACK TO ULUNDI-PLAZA TAXI RANK USING THE SAME ROUTE. KZPRERC2797716 - ULUNDI TO OKHUKHO (LOCAL) 12.24 FROM ULUNDI PLAZA TAXI RANK TURN RIGHT TO JOIN PRINCESS MAGOGO STREET, AND TURN LEFT TO JOIN KING DINIZULU HIGHWAY AND TURN LEFT TO KING CETSHWAYO\P700 PASS MGABABA RESERVE LOADING AND OFF LOADING ALONG THE ROAD PROCEED TO OKHUKHO MINE AND TURN BACK TO ULUNDI PLAZA TAXI RANK USING THE SAME ROUTE. KZPRERC2797765 - ULUNDI TO DUMANENI (LOCAL) FROM ULUNDI PLAZA TAXI RANK TURN RIGHT TO JOIN PRINCESS MAGOGO STREET AND TURN LEFT TO KING CETSHWAYO\P700 AND TURN RIGHT TO DUMANENI RESERVE LOADING AND OFF LOADING ALONG THE ROAD PASS TSHENILOLWAZI SCHOOL PROCEED TO DUMANENI AND PASS KWAMAYISE STORE AND PROCEED TO EKUJULENI SCHOOL AND TURN BACK TO ULUNDI-PLAZA TAXI RANK USING THE SAME ROUTE. 12.25 12.26 KZPRERC2797814 - ULUNDI TO HLOPHEKHULU (LOCAL) FROM ULUNDI-PLAZA TAXI RANK TURN RIGHT TO PRINCESS MAGOGO STREET AND TURN LEFT TO KING DINIZULU HIGHWAY AND TURN LEFT TO KING CETSHWAYO AND TURN LEFT WITH D1700 PROCEED TO HLOPHEKHULU TURN RIGHT TO D1715 PASS KWAGIJIMA STORE AND TURN BACK AND TURN BACK AND TURN BACK AT HLOPHEKHULU RESERVE AND TURN BACK TO ULUNDI-PLAZA TAXI RANK USING THE SAME ROUTE. TURN BACK AT HLOPHEKHULU RESERVE AND TURN BACK TO ULUNDI-PLAZA TAXI HANK USING THE SAME HOUTE.

KZPRERC2797863 - ULUNDI TO KWACEZA (LOCAL)
FROM ULUNDI PLAZA TAXI RANK ASSOCIATION TURN RIGHT TO JOIN PRINCESS MAGOGO STREET AND TURN RIGHT TO JOIN KING DINUZULU
HIGHWAY PROCEED TO JOIN P522,PROCEED TO MADAKA RESERVE LOADING AND OFF LOADING ALONG THE ROAD, PROCEED TO NDINDE RESERVE
LOADING AND OFF LOADING ALONG THE ROAD, PROCEED TO MAME RESERVE, LOADING AND OFF LOADING ALONG THE ROAD PROCEED
TO EZIMFABENI RESERVE LOADING AND OFF LOADING ALONG THE ROAD, PROCEED TO DLABANE RESERVE LOADING AND OFF LOADING ALONG THE
ROAD, PROCEED TO DAMBA RESERVE LOADING AND OFF LOADING ALONG THE ROAD, PROCEED TO NHLONGA RESERVE LOADING AND OFF
LOADING ALONG THE ROAD, PROCEED TO KWA BRUSH RESERVE LOADING AND OFF LOADING AND OFF LOADING AND OFF
HULASIZWE RESERVE LOADING AND OFF LOADING ALONG THE ROAD, PROCEED TO WADDUVELA RESERVE, AND TURN WITH D1722 TO
THULASIZWE RESERVE LOADING AND OFF LOADING ALONG THE ROAD, PROCEED TO WADDUVELA RESERVE, AND TURN LEFT TO THULASIZWE
HOSPITAL AND TURN BACK TO CEZA HOSPITAL, PROCEED TO MPHONGOZINI SCHOOL LOADING AND OFF LOADING ALONG THE ROAD AND BACK TO
ULUNDI PLAZA TAXI RANK USING THE SAME ROUTE. 12.27 KZPRERC2797912 - ULUNDI TO ISITETEMUN IDLEBE (LOCAL)
FROM ULUNDI-TAXI RANK AND TURN RIGHT TO JOIN PRINCESS MAGOGO STREET AND TURN RIGHT TO JOIN KING DINIZULU HIGHWAY AND TURN
LEFT TO JOIN P244 AND PROCEED PASS NKONJENI AREA, AND PROCEED TO MILAHLANE RESERVE AND TURN RIGHT TO JOIN P704 PROCEED TO
KWAMAHLEZA RESERVE AND TURN RIGHT TO JOIN 2292,PROCEED TO GOQO RESERVE, PROCEED TO KWANGENETSHENI RESERVE AND TURN BACK
TO JOIN P704,PROCEED AND PASS IDLEBE STORE AND TURN RIGHT TO D1718, PASS IDLEBE SCHOOL AND TURN RIGHT WITH 2293 PROCEED TO
OGODWENI RESERVE PROCEED TO D1718 AND TURN RIGHT WITH P704 PASS MWELASE PRIMARY SCHOOL PROCEED TO MLOVU RESERVE AND
TURN BACK WITH P704 AND TURN RIGHT WITH D1719 TO ISITETEMU RESERVE LOADING AND OFF LOADING ALONG THE ROAD AND TURN BACK TO 12.28



LGKZNG43-2023-JAN

**REGION: ALL** 

KZPRERC279761 - ULUNDI TO OSUTHU (LOCAL)
 FROM ULUNDI PLAZA TAXI RANK TURN RIGHT TO JOIN PRINCESS MAGOGO STREET AND TURN RIGHT TO JOIN KING DINIZULU HIGHWAY PROCEED TO P522 PASS NDINDE RESERVE PROCEED PASS KWAMAME TURN LEFT WITH D1820 TO OSUTU RESERVE LOADING AND OFF LOADING ALONG THE ROAD PROCEED PASS SONKESHANA PRIMARY SCHOOL LOADING AND OFF LOADING ALONG THE ROAD PROCEED AND PASS OSUTHU SCHOOL LOADING AND OFF LOADING ALONG THE ROAD PROCEED AND PASS OSUTHU SCHOOL LOADING AND OFF LOADING ALONG THE ROAD AND PROCEED TO OSUTHU TAXI RANK LOADING AND OFF LOADING ALONG THE ROAD AND PROCEED TO OSUTHU TAXI RANK LOADING AND OFF LOADING ALONG THE ROAD AND PROCEED TO OSUTHU TAXI RANK LOADING AND OFF LOADING ALONG THE ROAD AND TURN BACK TO ULUNDI PLAZA TAXI RANK USING THE SAME ROUTE.
 12.30 KZPRERC2798010 - ULUNDI TO ESIGODIPHOLA (LOCAL)
 FROM ULUNDI PLAZA TAXI RANK AND TURN RIGHT TO JOIN PRINCESS MAGOGO STREET AND TURN LEFT TO JOIN KING DINIZULU HIGHWAY AND TURN RIGHT TO JOIN R34 LOADING AND OFF LOADING ALONG THE ROAD PROCEED AND PASS LANDULWAZI PRIMARY SCHOOL AND PROCEED TO ESIGODIPHOLA RESERVE LOADING AND OFF LOADING ALONG THE ROAD, PROCEED AND PASS LANDULWAZI PRIMARY SCHOOL LOADING AND OFF LOADING ALONG THE ROAD AND TURN BACK TO ULUNDI PLAZA TAXI RANK USING THE SAME ROUTE DETAILED.
 12.31 KZPRERC2798059 - ULUNDI TO DENNY DALTON (LOCAL)
 FROM ULUNDI PLAZA TAXI RANK AND TURN RIGHT TO JOIN PRINCESS MAGOGO STREET AND TURN LEFT TO JOIN KING DINIZULU HIGHWAY PROCEED TO ULUNDI 19 WITH PS2 AND TURN RIGHT TO JOIN PRINCESS MAGOGO STREET AND TURN RIGHT TO DENNY DALTON PASS MDUMEZWENI STORE LOADING AND OFF LOADING ALONG THE ROAD PROCEED TO P47 AND TURN RIGHT TO DENNY DALTON PASS MDUMEZWENI STORE LOADING AND OFF LOADING ALONG THE ROAD PROCEED AND TURN RIGHT WITH PASS BUHLEBELANGA SCHOOL LOADING AND OFF LOADING ALONG THE ROAD PROCEED AND TURN RIGHT WITH PASS BUHLEBELANGA SCHOOL LOADING ALONG THE ROAD PASS PENTECOSTAL CHURCH LOADING AND OFF LOADING ALONG THE RO

12.32 KZPRERCZ798108 - ULUNDI TO BABANANGO (LOCAL DISTANCE)
FROM ULUNDI – PLAZA TAXI RANK AND TURN RIGHT TO JOIN PRINCESS MAGOGO STREET AND TURN LEFT TO JOIN KING DINIZULU HIGHWAY, AND
PROCEED TO ULUNDI 19 WITH R 66 TO JOIN R34 PASS EMAKHOSINI RESERVE AND TURN LEFT TO BABANANGO RESERVE WITH P432 LOADING AND
OFF LOADING ALONG THE ROAD PROCEED WITH P432 TO BABANAGO PASS KONINGSDAL FARM PROCEED AND CROSS MPEMBENI BRIDGE
PROCEED TO P250,LOADING AND OFF LOADING ALONG THE ROAD TURN RIGHT TO JOIN P48 PROCEED TO BABANANGO LOADING AND OFF LOADING
ALONG THE ROAD,PASS BABANANGO VILLAGE PROCEED TO BABANANGO TAXI RANK AND TURN BACK TO ULUNDI –PLAZA TAXI RANK USING THE
SAME POLITE

12.33 KZPRERC2798157 - ULUNDI VIA KWACEZA TO VRYHEID (LONG DISTANCE)
FROM ULUNDI-PLAZA TAXI RANK TURN RIGHT TO JOIN PRINCESS MAGOGO STREET AND TURN RIGHT TO JOIN KING DINIZULU HIGHWAY PROCEED
TO JOIN P522, PROCEED TO MADAKA RESERVE LOADING AND OFF LOADING ALONG THE ROAD, PROCEED TO NDINDE RESERVE LOADING AND OFF
LOADING ALONG THE ROAD, PROCEED TO MAME RESERVE, LOADING AND OFF LOADING ALONG THE ROAD PROCEED WITH P522 R66 AND TURN
LEFT TO KWA-CEZA PROCEED TO PHANGODE RESERVE LOADING AND OFF LOADING ALONG THE ROAD, PROCEED TO DAMBA RESERVE LOADING AND OFF LOADING ALONG THE ROAD, PROCEED TO
DAMBA RESERVE LOADING AND OFF LOADING ALONG THE ROAD, PROCEED TO NHLONGA RESERVE LOADING AND OFF LOADING ALONG THE ROAD,
PROCEED TO KWA-BRUSH RESERVE LOADING AND OFF LOADING ALONG THE ROAD,
PROCEED TO KWA-BRUSH RESERVE LOADING AND OFF LOADING ALONG THE ROAD,
PROCEED TO KWA-BRUSH RESERVE LOADING AND OFF LOADING ALONG THE ROAD,
PROCEED TO KWA-BRUSH RESERVE LOADING AND OFF LOADING ALONG THE ROAD,
PROCEED TO KWA-BRUSH RESERVE LOADING AND OFF LOADING ALONG THE ROAD,
PROCEED TO KWA-BRUSH RESERVE LOADING AND OFF LOADING ALONG THE ROAD,
PROCEED TO KWA-BRUSH RESERVE LOADING AND OFF LOADING ALONG THE ROAD,
PROCEED TO KWA-BRUSH RESERVE LOADING AND OFF LOADING ALONG THE ROAD,
PROCEED TO KWA-BRUSH RESERVE LOADING AND OFF LOADING ALONG THE ROAD,
PROCEED TO KWA-BRUSH RESERVE LOADING AND OFF LOADING AND OFF LOADING ALONG THE ROAD,
PROCEED TO KWA-BRUSH RESERVE LOADING AND OFF LOAD

VRYHEID TAXI RANK OFF LOADING AND TURN BACK TO KWADUVELA USING THE SAME ROUTE.

12.34

KZPRERC2798255 - ULUNDI TO DUMANENI (LOCAL)
FROM ULUNDI PLAZA TAX RANK TURN RIGHT TO JOIN PRINCESS MAGOGO STREET AND TURN LEFT TO JOIN KING DINUZULU AND TURN LEFT TO JOIN KING CETSHWAYO P700 PASS ONDINI MUSEUM PROCEED TO DUMANENI RESERVE LOADING AND OFFLOADING AND BACK THROUGH THE SAME POLITE.

12.35 KZPRERC2798304 - ULUNDI TO DUNDEE (LONG DISTANCE)
FROM ULUNDI TAXI RANK TURN RIGHT TO JOIN PRINCESS MAGOGO AND TURN LEFT TO JOIN KING DINIZULU HIGHWAY JOIN R66, PROCEED TO
ULUNDI19 AND TURN RIGHT TO JOIN R34 PROCEED AND TURN LEFT TO JOIN R33, TURN LEFT AND PROCEED WITH R33 TO DUNDEE AND TURN RIGHT
TAXI RANK. OFFLOAD AND LOAD PASSENGERS BACK TO ULUNDI USING THE SAME ROUTE.

12.36 KZPRERC2798353 - ULUNDI TO NEWCASTLE (LONG DISTANCE)
FROM ULUNDI PLAZA TAXI RANK TURN RIGHT TO JOIN PRINCESS MAGOGO TURN LEFT TO JOIN KING DINUZULU HIGHWAY JOIN R66 TURN RIGHT TO
JOIN R34 PROCEED AND TURN LEFT TO JOIN R 33 AND TURN LEFT PROCEED AND TURN RIGHT AT BLOOD RIVER INTERSECTION, PROCEED TURN
LEFT TO JOIN P483 TURN LEFT TO JOIN N11 TURN RIGHT TO JOIN ALLEN STREET JOIN MURCHISON STREET AND TURN TO NEWCASTLE TAXI RANK
USING VOORTREKKER STREET DROP PASSENGERS, PICK UP PASSENGERS AND RETURN TO ULUNDI USING THE SAME ROUTE.

12.37 KZPRERC2798402 - ULUNDI TO LADYSMITH (LONG DISTANCE)
FROM ULUNDI TAXI RANK TURN RIGHT TO JOIN PRINCESS MAGOGO STREET, TURN LEFT TO JOIN KING DINUZULU HIGHWAY, PROCEED TO ULUNDI
19 TURN RIGHT TO JOIN R34, PROCEED TO R33, PROCEED TO DUNDEE PROCEED TO R602, PROCEED TO N11 BECOMING NEWCASTLE ROAD,
PROCEED TO LADYSMITH TAXI RANK ON QUEEN STREET OFF LOADING AND LOADING AND BACK TO ULUNDI USING THE SAME ROUTE.



LGKZNG43-2023-JAN

**REGION: ALL** 

Application Number: APP0148908

3) Applicant: SM HLABISA ID NO. 5201145659081

Association: DURBAN LINER TAXI ASSOCIATION

**Existing Licence Holder:** NOT APPLICABLE **ID NO.** NOT APPLICABLE 5)

Type of application: NEW OPERATING LICENCE 7)

Vehicle Type: MINIBUS TAXI 9) Region: DURBAN CENTRAL 11)

Gazette Number: LGKZNG43-2023-JAN 2)

4) Applicant Address: P O BOX 76909 MARBLEBAY **DURBAN** KWA-ZULU NATAL

4035

**Existing Licence Holder Address:** 6)

NOT APPLICABLE

Operating Licence Number: LKNKZN0154218 8)

1 X 9-16 (SEATED) + 0 (STANDING) 10)

12.1

2206LS2206LS00147581 - DURBAN LINER
FROM THEATRE LANE, RANK NO. 82 WEST STREET, LEFT INTO RUSSELL STREET, RIGHT INTO ALICE STREET, LEFT INTO ALBERT STREET INTO
UMGENI ROAD, NO PICKING UP OF PASSENGERS, INTO NORTH COAST ROAD, RIGHT INTO OLD NORTH COAST ROAD TO RED HILL POST OFFICE, NO
PICKING UP OF PASSENGERS AND RETURN ALONG NORTH COAST ROAD, UMGENI ROAD, SOLDIERS WAY, RIGHT INTO QUEEN STREET, RIGHT INTO
RUSSELL STREET, LEFT INTO LEOPOLD STREET, RIGHT INTO WARWICK AVENUE, RIGHT INTO ALICE STREET, RIGHT INTO MARKET ROAD, LEFT INTO
WEST STREET, LEFT INTO BROOK STREET, RIGHT INTO THEATRE LANE AND PROCEED TO RANK 82.

12.2 220BHH220BHI00198922 - THEATRE LANE TO SETTLERS'S NURSES HOME (HUTCHINISON ROAD).

A. FROM THEATRE LANE (RANK 82)INTO DR PIXLEY KA SEME STREET WEST STREET THEN LEFT INTO JOSEPH NDULI STREET
(RUSSELSTREET), PROCEED ALONG JOSEPH NDULI STREET THEN LEFT INTO JULIUS NYERERE AVE(WARWICK AVE), THEN LEFT INTO MARKET ROAD.
RIGHT INTO KHUZIMPI SHEZI ROAD (WILLIAMS ROAD), TURN INTO TOMATO HALL TO PICK UP PASSENGERS. FROM TOMATO HALL IN MARKET ROAD
TURN LEFT INTO DR PIXLEY KA SEME STREET. AT THE FIRST SET OF ROBOTS, TURN RIGHT INTO KHUZIMPI SHEZI ROAD. PROCEED ALONG THIS ROAD AND TURN INTO FARIMOND ROAD ORD. PROVE PARIMOND ROAD WHICH TURNS INTO
HILLIER ROAD. AT THE STOP STREET TURN LEFT INTO BARTLE ROAD. THEN TURN RIGHT INTO DIRK UYS STREET. PROCEED ALONG THIS ROAD
WHICH TURNS INTO HUTCHINSON ROAD INTO SETGTLER'S NURSES HOME. AT THIS POINT, MAKE A TURN AND RETURN. AS YOU GO DOWN HILLIER
ROAD TURN LEFT AT THE ROBOTS INTO UMBILO ROAD. PROCEED ALONG UMBILO ROAD WHICH SPLITS INTO TWO FURTHER DOWN. TAKE THE
MAPHALALA STREET, (GALE STREET) ROUTE AND PROCEED ALONG MAGWAZA MAPHALALA STREET INTO JULIUS NYERERE AVE (WARWICK AVE)
PROCEED ALONG JULIUS NYERERE AVE AND AT THE SET OF ROBOT UNDER THE FREEWAY BRIDGES, TURN RIGHT INTO JOHANNES NKOSI
STREET, PROCEED ALONG JOHANNES NKOSI STREET AND TURN RIGHT INTO SOLDIERS WAY, PROCEED ALONG SOLDIERS WAY AND TURN RIGHT
INTO QUEEN STREET. PROCEED ALONG QUEEN STREET AND TURN RIGHT INTO JOSEPH NDULI STREET. AT THE SET OF ROBOTS TURN LEFT INTO
JULIUS NYERERE AVE.PROCEED ALONG THIS ROAD INTO MARKET ROAD. AT THE SET OF ROBOTS TURN LEFT INTO DRIVEY KA SEME ROAD. AT
THE FIRST SET OF ROBOTS, TURN LEFT AND BACK INTO THEATRE LANE.

220BHH220BH 100198823 - EROM THEATRE LANE TO S. J. SMITH HOSTE! (WEMA)

12.3 220BHH220BHJ00198923 - FROM THEATRE LANE TO S.J SMITH HOSTEL (WEMA).

FROM THEATRE ALNE (RANK 28) INTO DR PIXLEY KA SEME STREET(WEST STREET)THEN LEFT INTO JOSEPH NDULI STREET(RUSSEL STREET).PROCEED ALONG JOSEPH NDULI STREET THEN LEFT INTO JULIUS NYERERE AVE (WARWICK AVE).THEN LEFT INTO MARKET ROAD.RIGHT INTO KHUZIMPI SHEZI ROAD (WARWICK ROAD) TURN INTO TOMATO HALL TO PICK UP PASSENGERS.

FROM TOMATO HALL IN MARKET ROAD TURN LEFT INTO DR PIXLEY KA SEME ROAD.AT THE ROBOTS TURN RIGHT INTO KHUZIMPI SHEZI ROAD.PROCEED ALONG THIS ROAD INTO SYDNEY ROAD. TURN LEFT INTO SARNIA ROAD.PROCEED ALONG THIS ROUTE TO JOIN SOLOMON MAHLANGU DRIVE(EDWIN SWALES DRIVE MTE).AT THE FIRST SET OF ROBOTS TURN RIGHT INTO SOUTH COAST ROAD.PROCEED ALONG SOUTH COAST ROAD INTO CLAIWOOD THEN INTO MOBENIALONG SOUTH COAST ROAD YOU'LL COME TO AN ENGEN JABULA SERVICE STATION ON THE RIGHT. AT THIS POINT, MAKE A U TURN AND RETURN BACK

220BHH220BHL00198924 - THEATRE LANE TO UMHLATHUZANA. 12.4

FROM THEATRE LANE (RANK 82 )INTO DR PIXLEY KA SEME STREET (WET STREET) THEN LEFT INTO JOSEPH NDULI STREET (RUSSEL STREET) PROCEED ALONG JOSEPH NDULI STREET THEN LEFT INTO JULIUS NYERERE AVE (WARWICK AVE). THEN LEFT INTO MARKET ROAD RIGHT INTO KHUZIMPI SHEZI ROAD (WILLIAMS ROAD) TURN INTO TOMATO HALL TO PICK UP PASSENGERS.

FROM TOMATO HALL IN MARKET ROAD TURN LEFT IN TO DR PIXLEY KA SEME ROAD. PROCEED ALONG THIS ROAD AND TURN RIGHT INTO PARK STREET. PROCEED ALONG PARK STREET AND TURN RIGT INTO THE CHIEF ALBERT LUTHULI SOUTHERN FREEWAY (M4) PROCEED ALONG THIS ROAD AND TAKE THE SOLOMON MAHLANGU DRIVE OFF RAMP. PROCEED ALONG THIS ROUTE TO JOIN SOLOMON MAHLANGU DRIVE (M7W). AT THE SET OF ROBOTS TURN LEFT INTO SOUTH COAST ROAD, PROCEED ALONG SOUTH COAST ROAD INTO CLAIRWOOD. WHEN IN CLAIRWOOD MAKE A U TURN AT THE INTERSECTION OF SOUTH COAST ROAD AND BLAMEY ROAD AND TURN BACK. PROCEED ALONG SOUTH COAST ROAD AND TURN LEFT INTO SEAWARD ROAD. PICK UP PASSENGERS AND PROCEED ALONG THIS ROAD WHICH TURNS INTO UMHLATUZANA ROAD. PROCEED ALONG UMHLATUZANA ROAD AND TURN LEFT INTO HARDEN ROAD. PROCEED ALONG THIS ROAD INTO THE SEAVIEW INDUSTRIAL AREA. THE ROAD WINDS BACK INTO UMHLATHUZANA ROAD. PROCEED TO DROP OFF PASSENGERS AT CO, POUND ROAD AND RETURN TO CONTINUE ALONG THIS ROUTE TOWARDS DEEPDALED ROAD AT DEEPDALE ROAD MAKE A U TURN AND RETURN BACK.

220BHH2206LP00198925 - THEATRE LANE TO MAYDON WHARF 12.5

PROM THEATRE LANG (WILLIAMS SOAD). THEN THE LANG TO MATDOM WHARF FROM THEATRE LANG (MATDOM WHARF FROM THEATRE LANG (MATDOM WHARF). PROCEED ALONG JOSEPH NDULI STREET (RUSSEL STREET). PROCEED ALONG JOSEPH NDULI STREET THEN LEFT INTO JULIUS NYERERE AVE (WARWICK AVE)THEN LEFT INTO MARKET ROAD. RIGHT INTO KHUZIMPI SHEZI ROAD (WILLIAMS ROAD). TURN INTO TOMATO HALL TO PICK UP PASSENGERS.

FROM TOMATO HALL IN MARKET ROAD TURN LEFT INTO DR PIXLEY KA SEME ROAD. TURN RIGHT INTO KHUZIMPI SHEZI ROAD. AT THE SECOND SET OF ROBOTS TURN RIGHT AND PROCEED TOWARDS MARGARET MNCADI AVENUE. AT THE ROBOTS UNDER THE M4 SOUTHERN FREEWAY TURN RIGHT INTO MAYDON ROAD. PROCEED ALONG THIS ROAD AND TURN RIGHT INTO CRABTREE ROAD. PROCEED ALONG THIS ROAD AND AT THE INTERSECTION OF SOUTH COAST ROAD A ND SOLOMON MAHLANGU DRIVE TURN RIGHT AND RETURN.



LGKZNG43-2023-JAN

**REGION: ALL** Application Number: APP0148916 Gazette Number: LGKZNG43-2023-JAN 2) 3) Applicant: T BUTHELEZI 4) Applicant Address: ID NO. 5706215430080
Association: POMEROY TAXI ASSOCIATION **POMEROY** 

**Existing Licence Holder:** NOT APPLICABLE **ID NO.** NOT APPLICABLE 5)

Type of application: NEW OPERATING LICENCE 7)

Vehicle Type: MINIBUS 9) Region: UMZINYATHI

**Existing Licence Holder Address:** 6) NOT APPLICABLE

3020

**Operating Licence Number: NOTAVAILABLE** 8)

1 X 15 (SEATED) + 0 (STANDING) 10)

11) 12.1

2001BC11008Z10053076 - APPROVED ROUTES POMEROY TAXI ASSOCIATION POMEROY TO JOHANNESBURG:
ALTERNATIVE 1 FROM: POMEROY TAXI RANK (SHEPSTONE STREET) TURN RIGHT INTO R33 POMEROY FOLLOW R33 TO HELPMEKAAR, FOLLOW R33
TO WILSON STREET, DUNDEE, FROM WILSON ST TURN LEFT INTO VICTORIA STREET (R68), FROM VICTORIA STREET TURN RIGHT INTO KARL
LANDMAN STREET (R68), FROM KARL LANDMAN STREET FOLLOW R68, FROM R68 TURN RIGHT INTO R621, FOLLOW R621 TO HATTINGSPRUIT, FROM
HATTINGSPRUIT FOLLOW R621 TO DANNHAUSER, FROM DANNHAUSER FOLLOW R621 TO N11 TURN RIGHT ONTO N11 FOLLOW N11 TO NEWCASTLE,
FROM NEWCASTLE TURN LEFT ONTO R34 (MEMEL), FOLLOW R34 TO MEMEL, FOLLOW R34 TO VREDE, FOLLOW R34 TO COMELIA (R103), FOLLOW
R103 TO VILLERS, FROM VILLERS TURN RIGHT ONTO N3, FOLLOW N3 TO HEIDELBURG, FOLLOW N3 TO JOHANNESBURG, FROM N3 TURN LEFT ONTO
M2, FROM M2 OFF- RAMP ONTO SIEMERT ROAD (M31), FROM SIMERT ROAD (M31) FOLLOW INTO END STREET, FROM END STREET OF RAMP ONTO
ANDERSON STREET, FROM ANDERSON STREET TO NUGGET STREET, FROM NUGGET STREET TURN LEFT INTO COMMISSIONER STREET, FROM DEVILLERS
STREET TURN LEFT INTO WANDERERS, FROM WANDERERS TURN LEFT INTO NOORD STREET JOHANNESBURG RAILWAY STATION TAXI RANK.

RETURN. POMEROY TO JOHANNESBURG

ALTERNATIVE 2 FROM POMEROY TAXI RANK (SHEPSTONE STREET) TURN RIGHT INTO R33 POMEROY, FOLLOW R33 TO HELPMEKAAR, FOLLOW R33 TO WILSON STREET, DUNDEE, FROM WILSON STREET TURN LEFT INTO VICTORIA STREET (R68), FROM VICTORIA STREET TURN RIGHT INTO KARL LANDMAN STREET (R68), FROM KARL LANDMAN STREET FOLLOW R68, FROM R68 TURN RIGHT INTO R621 FOLLOW R621 TO HATTINGSPRUIT, FROM LANDMAN STREET (R68), FROM KARL LANDMAN STREET FOLLOW R68, FROM R68 TURN RIGHT INTO R621 FOLLOW R621 TO HATTINGSPRUIT, FROM HATTINGSPRUIT FOLLOW R621 TO HATTINGSPRUIT, FROM DANNHAUSER, FROM DANNHAUSER FOLLOW R621 TO N11, TURN RIGHT N11, FOLLOW N11TO NEWCASTLE BYPASS, FROM NEWCASTLE BYPASS FOLLOW N11 TO VOLKSRUS (LAINGSNEK STREET), FROM LAINGSNEK STREET TURN LEFT INTO JOUBERT STREET, FROM JOUBERT STREET TURN RIGHT INTO DAN PIENAAR STREET (R543), FROM DAN PIENAAR STREET TURN RIGHT ONTO R23 FOLLOW R23 TO STANDERTON (BOTHA STREET), FROM BOTHA STREET TURN LEFT INTO KROG STREET, FROM KROG STREET EXIT STANDERTON ON R23 FOLLOW R23 PAS GREYLINGSTAD, FOLLOW R23 PASS BALFOUR, FOLLOW R23 TO HEILDELBURG, AT HEILDELBURG TURN RIGHT ONTO N3 JOHANNESBURG, FOLLOW N3 TO JOHANNESBURG, FROM N3 TURN LEFT ONTO M2, FROM M2 OFF RAMP ONTO SIEMERT ROAD (M31), FROM SIEMERT ROAD (M31), FROM SIEMERT ROAD (M31), FROM SIEMERT ROAD (M31), FROM SIEMERT ROAD (M31), FROM SIEMERT ROAD (M31), FROM SIEMERT ROAD (M31), FROM SIEMERT ROAD (M31), FOLLOW INTO END STREET

12.2 2001BC2001BC00053078 - POMEROY TO TUGELA FERRY

FROM POMEROY TAXI (SHEPSTONE STREET) TURN LEFT ONTO R33 FOLLOW R33 TO TUGELA FERRY TAXI RANK OFF- LOAD & LOAD AND RETURN

12.3 2001BC2207BP10053084 - POMEROY TO DUNDEE

> FROM POMEROY TAXI RANK (SHEPSTONE STREET) TURN LEFT ONTO R33 FOLLOW R33 TO HELPMEKAAR, FOLLOW R33 TO WILSON STREET, DUNDEE, FROM WILSON STREET (R68) TURN RIGHT INTO VICTORIA STREET (R68), FROM VICTORIA STREET (R68) TURN LEFT INTO TAXI RANK OFF LOCAL AND LOAD AND RETURN.

KZNNRCBC601NS115122 - FROM POMEROY TAXI RANK (SHEPSTONE STREET) TURN LEFT INTO R33, TURN RIGHT P363(EMZWENI) PASS EMSITHA OFF LOAD AND LOAD, ENTANYEZULU OFF LOAD AND LOAD, STRAIGHT TO MACHIJANE ROAD OFF LOAD AND LOAD, MKHAMU OFF LOAD AND LOAD, TURN 12.4 RIGHT TO KWALIDIMBI OFF LOAD AND LOAD AND RETURN USING THE SAME ROUTE

12.5 KZNNRCBC601NS115153 - FROM POMEROY TAXI RANK TURN RIGHT INTO R33, FOLLOW R33 PASS BHOVINI TURN LEFT TO P32 OFF LOAD AND LOAD, PASS MOZANE OFF LOAD AND LOAD, KWAMAYITHANQAZE OFF LOAD AND LOAD, FOLLOW HELPMEKAAR ROAD (P32) AND TURN LEFT P361 PASS DOUGLUS OFF LOAD AND LOAD, STRAIGHT TO ELENGE OFF LOAD AND LOAD AND RETURN BACK USING THE SAME ROUTE.

KZNNRCBC601NS115184 - POMEROY TO EMTHALENI 12.6

FROM POMEROY TAXI RANK TURN LEFT INTO R33, FOLLOW R33 AND TURN LEFT D2287, PASS GORDIN OFF LOAD AND LOAD, GO STRAIGHT WITH D2287 TO STARS OFF LOAD AND LOAD, PASS EMTHALENI OFF LOAD AND LOAD AND RETURN USING THE SAME ROUTE.

KZNNRCBC601NS115215 - FROM POMEROY TAXI RANK TURN LEFT INTO R33, FOLLOW R33, TURN RIGHT INTO P281, FOLLOW P281 PASS ESTHUBINI PICK AND DROP, FOLLOW P281 PASS KWASHANGASE PICK AND DROP, FOLLOW P281 PASS GUNJANE OFF LOAD AND LOAD, FOLLOW P281 PASS KWAMNYOVU PICK AND DROP, PASS EZWENI, PASS KWANOGEJANE, KWAKHATHELA OFF LOAD AND LOAD UP TO EMANGWENI, ESDIBE PICK AND 12.7 DROP AND RETURN USING THE SAME ROUTE

KZNNRCBC601NS115246 - POMEROY TO EMZENI 12.8

FROM POMEROY TAXI RANK (SHEPSTONE STREET) TURN LEFT INTO R33, FOLLOW R33 THEN TURN RIGHT INTO P281 PASS ESTHUBINI OFFLOAD AND LOAD, FOLLOW P281 TO KWASHANGASE PICK AND DROP, FOLLOW P281 PASS KWAMNYOVU OFFLOAD AND LOAD, PASS EMZWENI PICK AND DROP AND RETURN USING THE SAME ROUTE.

KZNNRCBC601NS115277 - FROM POMEROY TAXI RANK (SHEPSTONE STREET) TURN LEFT INTO R33 FOLLOW R33 TO ROAD FOUR PICK AND DROP, PASS GWAMANDA PICK AND DROP, PASS MAKHANKANE PICK AND DROP, PASS MQAWENI PICK AND DROP, PASS CHWAKA THEN TURN LEFT INTO D1273 FOLLOW D1273 PASS EMBONGOLWENI PICK AND DROP, PASS ESKHALENI PICK AND DROP PASS ESDAKENI PICK AND DROP, PASS KWATHISINI PICK AND DROP, PASS KWATHUSINI UP TO KWANOCOMBOSHE PICK AND DROP AND RETURN BACK USING THE SAME ROUTE. 12.9

KZNNRCBC601NS115308 - FROM POMEROY TAXI RANK (SHEPSTONE STREET) TURN LEFT INTO R33 FOLLOW R33 UP TO ROAD FOUR PICK AND DROP GWAMANDA PICK AND DROP, PASS MAKHANKANE PICK AND DROP, PASS MOAWENI PICK AND DROP, PASS CHWAKA THEN TURN LEFT INTO D1273 FOLLOW D1273 PASS EMBONGOLWENI PICK AND DROP, PASS ESKHALENI THAN TURN RIGHT TO KWAGXOBANYAWO PICK AND DROP AND RETURN USING THE SAME ROUTE.

12.11 KZPRERC2802371 - POMEROY TO EMAHLABA

FROM POMEROY TAXI RANK (SHEPSTONE STREET) TURN LEFT INTO R33 FOLLOW R33 TO ROUD FOUR PICK AND DROP TURN LEFT INTO P365 GWAMANDA PICK AND DROP PASS MAKHANKANE THEN TURN LEFT P365 PASS NTILI PICK AND DROP PASS EHAWINI, EMNGENI, EMAZABELA, EMAHLABA PICK AND DROP AND RETURN BACK USING THE SAME ROUTE.

12.12

KZPRERC2802420 - POMEROY TO OTHAME FROM POMEROY TAXI RANK (SHEPSTONE STREE) TURN LEFT INTO R33 FOLLOW R33 TO ROAD FOUR PICK AND DROP, FOLLOW GWAMANDA PICK AND DROP, PASS MAKHANKANE PICK AND DROP, PASS MOAWENI PICK AND DROP, PASS CHWAKA THEN TURN LEFT INTO D1273 FOLLOW D1273 PASS EMBONGOLWENI PASS ESIKHALENI PICK AND DROP FOLLOW D1273 THEN TURN RIGHT KWADUMA PICK AND DROP PASS OSIZWENI PICK AND DROP PASS EMAWELE PICK AND DROP UP TO OTHAME PICK AND DROP AND RETURN BACK USING THE SAME ROUTE.



LGKZNG43-2023-JAN

**REGION: ALL** 

12.13

KZPRERC2802469 - POMEROY TO GREYTOWN
FROM GREYTOWN TAXI RANK (SHEPSTONE STREET) TURN LEFT INTO R33 FOLLOW R33 PASS TUGELA FERRY PASS KOPI, PASS KEATES DRIFT,
PASS NGOME AND DROP OFF, FOLLOW R33 THEN TURN RIGHT INTO R74, FOLLOW R74 AND TURN LEFT INTO BELL STREET AND TURN LEFT INTO
SARGEANT STREET UP TO GREYTOWN TAXI RANK DROP OFF AND PICK UP AND RETURN USING THE SAME ROUTE.



LGKZNG43-2023-JAN

**REGION: ALL** 

Application Number: APP0148917 Gazette Number: LGKZNG43-2023-JAN 2) 3) Applicant: T BUTHELEZI 4) Applicant Address: ID NO. 5706215430080
Association: POMEROY TAXI ASSOCIATION **POMEROY** 3020 **Existing Licence Holder:** NOT APPLICABLE **ID NO.** NOT APPLICABLE **Existing Licence Holder Address:** 5) 6) NOT APPLICABLE

Type of application: NEW OPERATING LICENCE **Operating Licence Number: NOTAVAILABLE** 7) 8)

Vehicle Type: MINIBUS 1 X 15 (SEATED) + 0 (STANDING) 9) 10)

Region: UMZINYATHI 11)

2001BC11008Z10053076 - APPROVED ROUTES POMEROY TAXI ASSOCIATION POMEROY TO JOHANNESBURG:
ALTERNATIVE 1 FROM: POMEROY TAXI RANK (SHEPSTONE STREET) TURN RIGHT INTO R33 POMEROY FOLLOW R33 TO HELPMEKAAR, FOLLOW R33
TO WILSON STREET, DUNDEE, FROM WILSON ST TURN LEFT INTO VICTORIA STREET (R68), FROM VICTORIA STREET TURN RIGHT INTO KARL
LANDMAN STREET (R68), FROM KARL LANDMAN STREET FOLLOW R68, FROM R68 TURN RIGHT INTO R621, FOLLOW R621 TO HATTINGSPRUIT, FROM
HATTINGSPRUIT FOLLOW R621 TO DANNHAUSER, FROM DANNHAUSER FOLLOW R621 TO N11 TURN RIGHT ONTO N11 FOLLOW N11 TO NEWCASTLE,
FROM NEWCASTLE TURN LEFT ONTO R34 (MEMEL), FOLLOW R34 TO MEMEL, FOLLOW R34 TO VREDE, FOLLOW R34 TO COMELIA (R103), FOLLOW
R103 TO VILLERS, FROM VILLERS TURN RIGHT ONTO N3, FOLLOW N3 TO HEIDELBURG, FOLLOW N3 TO JOHANNESBURG, FROM N3 TURN LEFT ONTO
M2, FROM M2 OFF- RAMP ONTO SIEMERT ROAD (M31), FROM SIMERT ROAD (M31) FOLLOW INTO END STREET, FROM END STREET OF RAMP ONTO
ANDERSON STREET, FROM ANDERSON STREET TO NUGGET STREET, FROM NUGGET STREET TURN LEFT INTO COMMISSIONER STREET, FROM DEVILLERS
STREET TURN LEFT INTO WANDERERS, FROM WANDERERS TURN LEFT INTO NOORD STREET JOHANNESBURG RAILWAY STATION TAXI RANK. 12.1

RETURN. POMEROY TO JOHANNESBURG

ALTERNATIVE 2 FROM POMEROY TAXI RANK (SHEPSTONE STREET) TURN RIGHT INTO R33 POMEROY, FOLLOW R33 TO HELPMEKAAR, FOLLOW R33 TO WILSON STREET, DUNDEE, FROM WILSON STREET TURN LEFT INTO VICTORIA STREET (R68), FROM VICTORIA STREET TURN RIGHT INTO KARL LANDMAN STREET (R68), FROM KARL LANDMAN STREET FOLLOW R68, FROM R68 TURN RIGHT INTO R621 FOLLOW R621 TO HATTINGSPRUIT, FROM LANDMAN STREET (R68), FROM KARL LANDMAN STREET FOLLOW R68, FROM R68 TURN RIGHT INTO R621 FOLLOW R621 TO HATTINGSPRUIT, FROM HATTINGSPRUIT FOLLOW R621 TO HATTINGSPRUIT, FROM DANNHAUSER, FROM DANNHAUSER FOLLOW R621 TO N11, TURN RIGHT N11, FOLLOW N11TO NEWCASTLE BYPASS, FROM NEWCASTLE BYPASS FOLLOW N11 TO VOLKSRUS (LAINGSNEK STREET), FROM LAINGSNEK STREET TURN LEFT INTO JOUBERT STREET, FROM JOUBERT STREET TURN RIGHT INTO DAN PIENAAR STREET (R543), FROM DAN PIENAAR STREET TURN RIGHT ONTO R23 FOLLOW R23 TO STANDERTON (BOTHA STREET), FROM BOTHA STREET TURN LEFT INTO KROG STREET, FROM KROG STREET EXIT STANDERTON ON R23 FOLLOW R23 PAS GREYLINGSTAD, FOLLOW R23 PASS BALFOUR, FOLLOW R23 TO HEILDELBURG, AT HEILDELBURG TURN RIGHT ONTO N3 JOHANNESBURG, FOLLOW N3 TO JOHANNESBURG, FROM N3 TURN LEFT ONTO M2, FROM M2 OFF RAMP ONTO SIEMERT ROAD (M31), FROM SIEMERT ROAD (M31), FROM SIEMERT ROAD (M31), FROM SIEMERT ROAD (M31), FROM SIEMERT ROAD (M31), FROM SIEMERT ROAD (M31), FROM SIEMERT ROAD (M31), FROM SIEMERT ROAD (M31), FOLLOW INTO END STREET

12.2 2001BC2001BC00053078 - POMEROY TO TUGELA FERRY

FROM POMEROY TAXI (SHEPSTONE STREET) TURN LEFT ONTO R33 FOLLOW R33 TO TUGELA FERRY TAXI RANK OFF- LOAD & LOAD AND RETURN

12.3 2001BC2207BP10053084 - POMEROY TO DUNDEE

> FROM POMEROY TAXI RANK (SHEPSTONE STREET) TURN LEFT ONTO R33 FOLLOW R33 TO HELPMEKAAR, FOLLOW R33 TO WILSON STREET, DUNDEE, FROM WILSON STREET (R68) TURN RIGHT INTO VICTORIA STREET (R68), FROM VICTORIA STREET (R68) TURN LEFT INTO TAXI RANK OFF LOCAL AND LOAD AND RETURN.

KZNNRCBC601NS115122 - FROM POMEROY TAXI RANK (SHEPSTONE STREET) TURN LEFT INTO R33, TURN RIGHT P363(EMZWENI) PASS EMSITHA OFF LOAD AND LOAD, ENTANYEZULU OFF LOAD AND LOAD, STRAIGHT TO MACHIJANE ROAD OFF LOAD AND LOAD, MKHAMU OFF LOAD AND LOAD, TURN 12.4 RIGHT TO KWALIDIMBI OFF LOAD AND LOAD AND RETURN USING THE SAME ROUTE

12.5 KZNNRCBC601NS115153 - FROM POMEROY TAXI RANK TURN RIGHT INTO R33, FOLLOW R33 PASS BHOVINI TURN LEFT TO P32 OFF LOAD AND LOAD, PASS MOZANE OFF LOAD AND LOAD, KWAMAYITHANQAZE OFF LOAD AND LOAD, FOLLOW HELPMEKAAR ROAD (P32) AND TURN LEFT P361 PASS DOUGLUS OFF LOAD AND LOAD, STRAIGHT TO ELENGE OFF LOAD AND LOAD AND RETURN BACK USING THE SAME ROUTE.

KZNNRCBC601NS115184 - POMEROY TO EMTHALENI 12.6

FROM POMEROY TAXI RANK TURN LEFT INTO R33, FOLLOW R33 AND TURN LEFT D2287, PASS GORDIN OFF LOAD AND LOAD, GO STRAIGHT WITH D2287 TO STARS OFF LOAD AND LOAD, PASS EMTHALENI OFF LOAD AND LOAD AND RETURN USING THE SAME ROUTE.

KZNNRCBC601NS115215 - FROM POMEROY TAXI RANK TURN LEFT INTO R33, FOLLOW R33, TURN RIGHT INTO P281, FOLLOW P281 PASS ESTHUBINI PICK AND DROP, FOLLOW P281 PASS KWASHANGASE PICK AND DROP, FOLLOW P281 PASS GUNJANE OFF LOAD AND LOAD, FOLLOW P281 PASS KWAMNYOVU PICK AND DROP, PASS EZWENI, PASS KWANOGEJANE, KWAKHATHELA OFF LOAD AND LOAD UP TO EMANGWENI, ESDIBE PICK AND 12.7 DROP AND RETURN USING THE SAME ROUTE

KZNNRCBC601NS115246 - POMEROY TO EMZENI 12.8

FROM POMEROY TAXI RANK (SHEPSTONE STREET) TURN LEFT INTO R33, FOLLOW R33 THEN TURN RIGHT INTO P281 PASS ESTHUBINI OFFLOAD AND LOAD, FOLLOW P281 TO KWASHANGASE PICK AND DROP, FOLLOW P281 PASS KWAMNYOVU OFFLOAD AND LOAD, PASS EMZWENI PICK AND DROP AND RETURN USING THE SAME ROUTE.

KZNNRCBC601NS115277 - FROM POMEROY TAXI RANK (SHEPSTONE STREET) TURN LEFT INTO R33 FOLLOW R33 TO ROAD FOUR PICK AND DROP, PASS GWAMANDA PICK AND DROP, PASS MAKHANKANE PICK AND DROP, PASS MQAWENI PICK AND DROP, PASS CHWAKA THEN TURN LEFT INTO D1273 FOLLOW D1273 PASS EMBONGOLWENI PICK AND DROP, PASS ESKHALENI PICK AND DROP PASS ESDAKENI PICK AND DROP, PASS KWATHISINI PICK AND DROP, PASS KWATHUSINI UP TO KWANOCOMBOSHE PICK AND DROP AND RETURN BACK USING THE SAME ROUTE. 12.9

KZNNRCBC601NS115308 - FROM POMEROY TAXI RANK (SHEPSTONE STREET) TURN LEFT INTO R33 FOLLOW R33 UP TO ROAD FOUR PICK AND DROP GWAMANDA PICK AND DROP, PASS MAKHANKANE PICK AND DROP, PASS MOAWENI PICK AND DROP, PASS CHWAKA THEN TURN LEFT INTO D1273 FOLLOW D1273 PASS EMBONGOLWENI PICK AND DROP, PASS ESKHALENI THAN TURN RIGHT TO KWAGXOBANYAWO PICK AND DROP AND RETURN USING THE SAME ROUTE.

12.11 KZPRERC2802371 - POMEROY TO EMAHLABA

FROM POMEROY TAXI RANK (SHEPSTONE STREET) TURN LEFT INTO R33 FOLLOW R33 TO ROUD FOUR PICK AND DROP TURN LEFT INTO P365 GWAMANDA PICK AND DROP PASS MAKHANKANE THEN TURN LEFT P365 PASS NTILI PICK AND DROP PASS EHAWINI, EMNGENI, EMAZABELA, EMAHLABA PICK AND DROP AND RETURN BACK USING THE SAME ROUTE.

12.12

KZPRERC2802420 - POMEROY TO OTHAME FROM POMEROY TAXI RANK (SHEPSTONE STREE) TURN LEFT INTO R33 FOLLOW R33 TO ROAD FOUR PICK AND DROP, FOLLOW GWAMANDA PICK AND DROP, PASS MAKHANKANE PICK AND DROP, PASS MOAWENI PICK AND DROP, PASS CHWAKA THEN TURN LEFT INTO D1273 FOLLOW D1273 PASS EMBONGOLWENI PASS ESIKHALENI PICK AND DROP FOLLOW D1273 THEN TURN RIGHT KWADUMA PICK AND DROP PASS OSIZWENI PICK AND DROP PASS EMAWELE PICK AND DROP UP TO OTHAME PICK AND DROP AND RETURN BACK USING THE SAME ROUTE.



LGKZNG43-2023-JAN

**REGION: ALL** 

12.13 KZPRERC2802469 - POMEROY TO GREYTOWN
FROM GREYTOWN TAXI RANK (SHEPSTONE STREET) TURN LEFT INTO R33 FOLLOW R33 PASS TUGELA FERRY PASS KOPI, PASS KEATES DRIFT,
PASS NGOME AND DROP OFF, FOLLOW R33 THEN TURN RIGHT INTO R74, FOLLOW R74 AND TURN LEFT INTO BELL STREET AND TURN LEFT INTO
SARGEANT STREET UP TO GREYTOWN TAXI RANK DROP OFF AND PICK UP AND RETURN USING THE SAME ROUTE.



LGKZNG43-2023-JAN

**REGION: ALL** 

1)	Application Number: APP0148921	2)	Gazette Number: LGKZNG43-2023-JAN					
3)	Applicant: ME GWALA ID NO. 7704215717083 Association: TUGELA FERRY TAXI ASSOCIATION	4)	Applicant Address: PO BOX 3097 TUGELA FERRY					
5)	Existing Licence Holder: NOT APPLICABLE ID NO. NOT APPLICABLE	6)	3010 Existing Licence Holder Address: NOT APPLICABLE					
7)	Type of application: NEW OPERATING LICENCE	8)	Operating Licence Number: NOTAVAILABLE					
9)	Vehicle Type: MINIBUS	10)	1 X 15 (SEATED) + 0 (STANDING)					
11)	11) Region: UMZINYATHI							
12.1	196RCN8500T636 - FROM TUGELA FERRY TAXI RANK TURN LEFT INTO R33, FOLLOW R33 PASS CWAKA, PASS POMEROY, PASS HELPMEKAAR POLICE STATION, CARRY ON WITH R33 TO WILSON STREET TILL SECOND ROBOTS, TURN LEFT INTO WILSON STREET, TURN WITH VICTORIA STREET, THEN TURN LEFT TO DUNDEE TAXI RANK, DROP OFF AND PICK UP AND RETURN BACK WITH PASSENGERS USING THE SAME ROUTE.							
12.2	196RCN8500T652 - FROM TUGELA FERRY TAXI RANK TURN RIGHT WITH R33 PASS HOSPITAL TO NGIDI, THEN TURN WITH D1363 PASS STHUBENI PICK UP AND DROP PASS GUNJANA UP TO MLILWENI AREA OF MZWENI DROP OFF AND PICK UP AND RETURN BACK USING THE SAME ROUTE UP TO TUGELA FERRY TAXI RANK.							
12.3	2202C722068T10052777 - TUGELA FERRY TO PIETERMARITZBURG FROM APPROVED TAXI RANK IN TUGELA FERRY INTO R33 PASS GREYTOWN, PASS NEW HANOVER INTO OLD GREYTOWN ROAD INTO PIETERMARITZBURG TAXI RANK, RETURN ALONG FORWARD ROUTE IN REVERSE.							
12.4	2202DH1205GJ10052783 - TUGELA FERRY TO JOHANNESBURG: FROM APPROVED RANK IN TUGELA FERRY PASS POMERCY, DUNDEE PASS NEW CASTLE PASS VOLKSRUST, STANDERTON PASS BALFOUR INTO HEIDELBURG INTO N3 PROCEED TO JOHANNESBURG TAXI RANK OFFLOAD, LOAD AND RETURN ALONG THE FORWARD ROUTE IN RESERVE.							
12.5	2202DH2202C710052780 - TUGELA FERRY TO GREYTOWN FROM APPROVED TAXI RANK IN TUGELA FERRY INTO R33 ROADS, PASS KEATES DRIFT - INTO GREYTOWN TAXI RANK RETURN ALONG THE SAME ROUTE.							
12.6	2202DH2202DH00052781 - TUGELA FERRY TO POMEROY FROM APPROVED TAXI RANK IN TUGELA FERRY INTO R33 AND PROCEED TO POMEROY TAXI RANK, RETURN ALONG THE SAME ROUTE.							
12.7	2202DH2206LS10052782 - TUGELA FERRY TO DURBAN FROM APPROVED TAXI RANK IN TUGELA FERRY INTO R33 PASS GREYTOWN PASS NEW HANOVER INTO OLD GREYTOWN ROAD INTO N3 DROP OFF PASSENGERS ONLY AT PINETOWN M13, BACK INTO N3 INTO ALICE STREET DROP AND LOAD PASSENGERS, RETURN ALONG THE FORWARD ROUTE IN RESERVE.							



LGKZNG43-2023-JAN

**REGION: ALL** 

1)	Application Number: APP0148924	2)	Gazette Number: LGKZNG43-2023-JAN				
3)	Applicant: NK LUTHULI ID NO. 7709021194088 Association: MAHLABATHINI-ULUNDI TRANS. ASSOCIATION	4)	Applicant Address: P O BOX 922 ULUNDI 3838				
5)	Existing Licence Holder: M SITHOLE ID NO. 6505125589087	6)	Existing Licence Holder Address: P O BOX 922 ULUNDI 3838				
7)	Type of application: DECEASED TRANSFER	8)	Operating Licence Number: LGKZN0803000916				
9)	Vehicle Type: MINIBUS	10)	1 X 15 (SEATED) + 0 (STANDING)				
11)	Region: ZULULAND						
12.1	2206YH21004R10051909 - ULUNDI TO DURBAN	2206YH21004R10051909 - ULUNDI TO DURBAN					
	FROM ULUNDI PLAZA TAXI RANK JOIN PRINCESS MAGOGO ROAD AND JOIN R66, PROCEED LEFT ALONG R66 UNTIL JOINING DOKODWENI RAM PLAZA STRAIGHT INTO N3. PROCEED ALONG N3 UNTIL DURBAN, TURN LEFT INTO ALICE STREET AND OFF-LOAD, TURN RIGHT UMNGENI ROAD (R102) AND TURN RIGHT INTO OSBORNE TAXI RANK (DURBAN STATION) OFF-LOAD AND LOAD, PROCEED WITH STAMFORT HILL ROAD AND TURN RIGHT INTO ARGYLE STREET (M4) NORTH COAST, TURN LEFT INTO UMHLANGA RIDGE INTO N2 NORTH OR PROCEED WITH M4 NORTH AND JOIN N2 NORTH AT BALLITO JUNCTION. RETURN TO ULUNDI PLAZA TAXI RANK USING THE SAME ROUTE.						
12.2	2206YH2207XJ10051905 - ULUNDI TO EMPANGENI						
	FROM ULUNDI PLAZA TAXI RANK JOIN PRINCESS MAGOGO ROAD AND PROCEED TO KIND DINIZULU HIGHWAY (R66) AND JOIN R34 AND TURN INTO BIYELA STREET TO OK TAXI RANK, OFFLOADING AND LOADING , REJOIN R34 TO MAXWELL OLD TAXI RANK LOAD AND OFF-LOAD. RETURN TO ULUNDI PLAZA TAXI RANK USING THE SAME ROUTE.						
12.3	2206YH2206Y410051906 - ULUNDI TO MELMOTH						
	FROM ULUNDI PLAZA TAXI RANK JOIN PRINCESS MAGOGO ROAD AND PROCEED TO KIND DINIZULU HIGHWAY (R66) AND JOIN R34, TURN LEFT TO MELMOTH, TURN LEFT INTO VICTORIA STREET INTO MELMOTH TAXI RANK. RETURN TO ULUNDI PLAZA TAXI RANK USING THE SAME ROUTE.						
12.4	2206YH2207J510051907 - ULUNDI TO VRYHEID						
	FROM ULUNDI PLAZA TAXI RANK JOIN PRINCESS MAGOGO ROAD AND PROPROCEED ALONG THE ROAD INTO VRYHEID AND JOIN CHURCH STREET IN STRETCH CRESCENT STREET DIRECT TO THE RAILWAY STATION TAXI RAI	TO VRYI	HEID PLAZA TAXI RANK, OFF-LOAD AND LOAD. PROCEED TO				
12.5	2206YH2209QU10051910 - ULUNDI TO MANDINI						
	FROM ULUNDI PLAZA TAXI RANK JOIN PRINCESS MAGOGO ROAD AND JOIN GINGINDLOVU, TURN RIGHT INTO MANDINI ROAD AND PROCEED TO MAND SAME ROUTE.						
12.6	2206YH2207EP10051913 - ULUNDI TO NKANDLA						
	FROM ULUNDI PLAZA TAXI RANK JOIN PRINCESS MAGOGO ROAD AND JOIN R66 SOUTH AND JOIN R68 NORTH. TURN LEFT INTO NKANDLA ROAD AND PROCEED TO NKANDLA TAXI RANK, OFF-LOAD AND LOAD. RETURN TO ULUNDI PLAZA TAXI RANK USING THE SAME ROUTE.						
12.7	2206YH2206YH00051915 - ULUNDI TO NQUTHU VIA BABANANGO						

FROM ULUNDI PLAZA TAXI RANK JOIN PRINCESS MAGOGO ROAD AND JOIN R66 SOUTH AND JOIN R68 TO BABANANGO, OFF-LOAD AT BABANANGO TAXI RANK. PROCEED ALONG R68 TO NQUTHU TAXI RANK, OFF-LOAD AND LOAD. RETURN BACK TO ULUNDI PLAZA TAXI RANK USING THE SAME ROUTE.



LGKZNG43-2023-JAN

**REGION: ALL** 

**Application Number:** APP0148943

Applicant: T NDLOVU 3) ID NO. 9107045510082 Association: NOT AVAILABLE

**Existing Licence Holder:** NOT APPLICABLE **ID NO.** NOT APPLICABLE 5)

Type of application: NEW OPERATING LICENCE 7)

Vehicle Type: MINIBUS 9)

12.1

Region: UMGUNGUNDLOVU 11)

2) Gazette Number: LGKZNG43-2023-JAN

**Applicant Address:** 4) P O BOX 666 **GREYTOWN** 

Existing Licence Holder Address: NOT APPLICABLE 6)

Operating Licence Number: NOTAVAILABLE 8)

1 X 15 (SEATED) + 0 (STANDING) 10)

KZPRERC2896696 - SCHOLARS AND THEIR PERSONAL EFFECTS:
ESKOPE MBUBA, MATIMATOLO AREA TO CANDABUTHULE HIGH SCHOOL
ESKOPE MBUBA UNDER MATIMATOLO AREA ON THE GRAVEL ROAD PICK UP 08 CHILDREN PROCEED STRAIGHT, GRAVEL ROAD D2505 PROCEED
STRAIGHT UNTIL MANDLAMU STORE PICK UP 03 CHILDREN PROCEED STRAIGHT UNTIL EFOUR STOP AND PICK UP THE LAST 04 CHILDREN,
PROCEED STRAIGHT UNTIL T-JUNCTION AND TURN LEFT TO JOIN D77 AND PROCEED STRAIGHT, PASS NTEMBISWENI RANK, PASS JEHOVAS
WITNESS CHURCH AND TURN LEFT TO CANDABUTHULE HIGH SCHOOL AND DROP OF ALL 15 CHILDREN.

IN REVERSE OF FORWARD JOURNEY



LGKZNG43-2023-JAN

**REGION: ALL** 

Application Number: APP0148947

3)

Applicant: JA NDABA ID NO. 7908075739083 Association: BERGVILLE TAXI ASSOCIATION

**Existing Licence Holder:** NOT APPLICABLE **ID NO.** NOT APPLICABLE 5)

Type of application: NEW OPERATING LICENCE 7)

Vehicle Type: MINIBUS 9)

11) Region: UTHUKELA

Gazette Number: LGKZNG43-2023-JAN 2)

**Applicant Address:** P.O BOX 397 BERGVILLE 4)

Existing Licence Holder Address: NOT APPLICABLE 6)

Operating Licence Number: NOTAVAILABLE 8)

1 X 15 (SEATED) + 0 (STANDING) 10)

2202ER2202ER00047770 - NGOBA TO BERGVILLE
FROM NGOBA TAXI RANK PROCEED STRAIGHT WITH P388 AND TURN INTO P394 AND TURN LRFT INTO P10-2 TURN LEFT TO P11-1 AND TURN RIGHT
TO WEST STREET AND TURN LEFT INTO BERGVILLE TAXI RANK AND RETURN USING THE SAME ROUTE. 12.1



2202C72207KA00054927 - ESHANE TO KRANSKOP

12.7

# **GAZETTE**

LGKZNG43-2023-JAN

**REGION: ALL** 

1)	Application Number: APP0148954	2)	Gazette Number: LGKZNG43-2023-JAN		
3)	Applicant: TP PHUNGULA` ID NO. 8910135914085 Association: MATIMATOLO TAXI ASSOCIATION	4)	Applicant Address: P O BOX 466 GREYTOWN 3250		
5)	Existing Licence Holder: NOT APPLICABLE ID NO. NOT APPLICABLE	6)	Existing Licence Holder Address: NOT APPLICABLE		
7)	Type of application: NEW OPERATING LICENCE	8)	Operating Licence Number: NOTAVAILABLE		
9)	Vehicle Type: MINIBUS	10)	1 X 15 (SEATED) + 0 (STANDING)		
11)	Region: UMGUNGUNDLOVU				
12.1	1 2202C72100H310054925 - 2. MATIMATOLO TO PIETERMARITZBURG FROM MATIMATOLO VIA D1627, TURN LEFT TO R74, PASS WELGEGUND GARAGE, THROUGH GREYTOWN AND JOIN R33, PASS NEW HANOVER TO PIETERMARITZBURG, CHURCH STREET, TURN RIGHT TO PIETERMARITZ STREET TO CHURCH STREET TO RANK (KWAMDAPHUNA), OFFLOAD AND LOAD PASSENGERS BACK TO MATIMATOLO VIA SAME ROUTE (NO PICKING UP IN GREYTOWN).				
12.2	2202C72100H310054928 - RIETVLEI TO PIETERMARITZBURG  FROM RIET VLEI TAXI RANK VIA R74, PASS HOWICK TO N3 TO PIETERMARITZBURG, BY CHURCH STREET AND TURN LEFT TO PIETERMARITZ STREET AND AGAIN TO CHURCH STREET TO KWAMDAPHUNA RANK WHERE WE OFFLOAD AND LOAD PASSENGERS BACK TO RIETVLEI.				
12.3 2202C72202C700054924 - ESHANE TO GREYTOWN FROM SHANE VIA D1627 AND R74, PASS WELGEGUND GARAGE TO GREYTOWN TURN LEFT TO SURGE		RN LEFT TO SURGENT STREET OFFLOAD AND LOAD PASSENGERS			
	BACK TO SHANE VIA SAME ROUTE.				
12.4	2202C72202C700054929 - ENTEMBENI TO GREYTOWN  FROM NTEMBISWENI VIA D1327 TO R74 PASS WELGEGUND GARAGE TO GREYTOWN TURN LEFT TO MATLAND STREET RIGHT INTO SURGENT STREET TO THE RANK OFF LOAD AND LOAD BACK TO MATIMATOLO VIA SAME ROUTE.				
12.5	2202C72202C700054930 - MBALANE TO GREYTOWN				
	FROM MBALANE VIA D21 PASS GREYTOWN TURN TO R622 TO GREYTOWN TURN RIGHT TO DURBAN STREET RIGHT INTO BELL STREET LEFT INTO SURGE3NT STREET LOAD BACK TO MBALANE VIA SAME ROUTE.				
12.6	2202C72207KA00054926 - MATIMATOLO TO DURBAN	2202C72207KA00054926 - MATIMATOLO TO DURBAN			
	FROM MATIMATOLO VIA D1627, TURN LEFT TO R74, PASS WELGEGUND GARAGE THROUGH GREYTOWN, JOIN R33, PASS NEW HANOVER, PASS PIETERMARITZBURG, JOIN N3 AGAIN TO DURBAN, OFFLOAD PASSENGERS TO BEREA STREET AND LOAD BACK TO MATIMATOLO USING THE SAME ROUTE.				

FROM SHANE VIA D1627 PASS AHRENS TURN RIGHT TO R74, TURN LEFT TO KRANSKOP , TURN LEFT TO THE RANK OFFLOAD AND LOAD PASSENGERS BACK TO MATIMATOLO VIA SAME ROUTE.



LGKZNG43-2023-JAN

**REGION: ALL** 

Application Number: APP0148956

3) Applicant: PP TSOTETSI

ID NO. 5808185650083

Association: MADADENI TAXI OWNERS ASSOCIATION

**Existing Licence Holder:** NOT APPLICABLE **ID NO.** NOT APPLICABLE 5)

Type of application: NEW OPERATING LICENCE 7)

Vehicle Type: MINIBUS 9) Region: AMAJUBA

11)

Gazette Number: LGKZNG43-2023-JAN 2)

4) Applicant Address: MADADENI KWAZULU- NATAL 2951

**Existing Licence Holder Address:** 6)

NOT APPLICABLE

Operating Licence Number: LGKZN0103000144 8)

1 X 15 (SEATED) + 0 (STANDING) 10)

12.1

2202BR2202BQ00057614 - MADADENI (KWABESTER) TO NEWCASTLE
FROM KWABESTER (TURN OFF TO ISCOR), VIA HOSTEL, VIA EGESINI, RIGHT AT ROAD INTERSECTION, RIGHT AT ZENZELE T-JUNCTION (BETWEEN 4
AND 5), VIA WALL TO WALL SHOP, VIA SURGERY, VIA EZINCWADINI, VIA MAZIBUYE TESTING STATION, LEFT OF RIGHT VIA AMAJUBA COLLEGE, VIA
MAGISTRATES OFFICE, VIA POLICE STATION, TURN RIGHT AT INGAGANE INTERSECTION AND ROBOT. AT KEYWAY MOORS PROCEED STRAIGHT VIA
RAILWAY STATION, VIA KARBOCHEM, TURN LEFT OR ENTER N11 ROAD, TURN RIGHT AT ALLEN STREET; VIA ARBOR PARK, POLICE
STATION/NEWCASTLE HIGH SCHOOL, TURN LEFT AT KIRKLAND STREET, TURN RIGHT AT VOORTREKKER STREET PROCEED ACROSS TERMINUS
STREET ENTER APPROVED NEWCASTLE TAXI RANK. RETURN WITH SAME ROUTE TO MADADENI TOWNSHIP OR FROM BESTER STOP T-DISJUNCTION
(ISCOR PTY LTD), TURN OFF. TURN LEFT AT EMATSHENI AMHLOPHE PROCEED STRAIGHT VIA OLD KZT DEPOT, VIA WORLD OF PRAISE CHURCH,
TURN RIGHT AT T-JUNCTION, TURN LEFT AT ROBOT BEER WHOLESALE, ENTER ROAD BETWEEN SECTION 2 EAST AND SECTION 5 WEST, TURN
RIGHT PROCEED ON ROAD, VIA SECTION 5, AMAJUBA COLLEGE, MAGISTRATES OFFICE AND POLICE STATION PROCEED TO INGAGANE T-JUNCTION,
TURN RIGHT TO INGAGANE INTERSECTION. AT KEWWAY MOTORS (MATUKUSA) ROBOT PROCEED STRAIGHT VIA RAILWAY STATION KARBOCHEM,
TURN LEFT ENTER ROAD 11 AND TURN RIGHT INTO ALLEN STREET TO NEWCASTLE. VIA ARBOR PARK TOWN HOUSES, PROCEED ON ALLEN STREET
ENTER NEWCASTLE, TURN LEFT AT KIRKLAND STREET, TURN RIGHT AT VOORTREKKER STREET PROCEED ACROSS TERMINUS STREET ENTER
APPROVED NEWCASTLE TAXI RANK. RETURN WITH SAME ROUTE TO MADADENI (KWANNEMBE) TO NEWCASTLE

12.2

2202BR2100F500057617 - MADADENI (KWANYEMBE) TO NEWCASTLE
FROM N SECTION TAXI RANK KWANYEMBE, TURN RIGHT ENTER P SECTION ENTER ROAD FROM P1 STOP, VIA POST BOX, TURN LEFT AT STAFFORD
CLINIC OR RIGHT. TURN RIGHT ENTER M SECTION, TURN RIGHT AT ROAD INTERSECTION VIA DEDANGIFUNDE HIGH SCHOOL, TURN LEFT
MUZIKAYISE JUNIOR PRIMARY, TURN RIGHT ENTER L SECTION STRAIGHT TURN LEFT ON ROAD BETWEEN SECTION 7 AND SECTION 6 TO MADADENI
BREWERY VIA VIRGINIA SUPERMARKET, VIA MADADENI LIGHT INDUSTRIES, VIA BINDA HARDWARE MOYOMUHLE TAXI RANK AND COMMUNITY
CENTRE. AT ROBOT TURN RIGHT ENTER MAIN ROAD P483 FROM NEWCASTLE TO OSIZWENI, BUFFALO FLATS AND UTRECHT TO NEWCASTLE AT
INGAGANE ROBOT CROSS-OVER INGAGANE RIVER TURN LEFT AT KEYWAY MOTORS ROBOT INTO ASIPHEPHE ROAD ENTER ALBERT WESSEL
ROAD. VIA LIGHT AND TEXTILE INDUSTRIES EMABHODINI TO NEWCASTLE VIA PROTECTION SERVICE TURN RIGHT ALLEN STREET PROCEED TURN
LEFT AT KIRKLAND STREET, TURN RIGHT AT VOORTREKKER STREET PROCEED ACROSS TERMINUS STREET, ENTER APPROVED NEWCASTLE TAXI
RANK. RETURN WITH SAME ROUTE TO MADADADAENI TOWNSHIP.

12.3 2202BB2100E500057618 - MADADENI TO NEWCASTLE

2202BH2100F500057618 - MADADENI 1O NEWCASILE
FROM R-SECTION TAXI RANK R826 HOUSE RIGHT, ENTER ROAD BETWEEN R-SECTION AND SECTION 6, TURN LEFT RASTA PAZZA SHOP, STRAIGHT,
VIA ZENZELE SHOPPING COMPLEX, VIA MADADENI HOSPITAL, TURN RIGHT AT INTERSECTION, VIA CRIPPLE CENTRE AND VIA CIRCUIT OFFICE, VIA
AMAJUBA TECHNOLOGY CENTRE, TURN LEFT ENTER SECTION 2, VIA AMAJUBA COLLEGE, VIA MAGISTRATES OFFICES AND MADADENI POLICE
SERVICE, TURN LEFT AT INGAGANE INTERSECTION ROBOT ROAD 483, VIA MATUKUSA NEW SETTLEMENT, AT AMATUKUSA ROBOT, TURN RIGHT INTO
ASIPHEPHE ROAD, PROCEED STRAIGHT ENTER ALBERT WESSELS ROAD, VIA EMABHODINI TEXTILE AND LIGHT INDUSTRIES. ALTERNATIVE ROUTE

ALTERNATIVE ROUTE
FROM EGESINI SECTION 7 R VIA KHULAKAHLE CRÈCHE, VIA MCEBOWOLWAZI PRIMARY SCHOOL, TURN RIGHT AT MCEBOWOLWAZI PRIMARY
SCHOOL, TURN LEFT AT L POST OFFICE BOX, TURN LEFT AT HOUSE L597, TURN RIGHT AT MAZULU HIGH SCHOOL, TURN LEFT AT ZENZELE
SUPERMARKET, VIA MADADENI HOSPITAL, TURN RIGHT AT ROAD INTERSECTION, VIA CRIPPLE CENTRE, VIA EDUCATION CIRCUIT OFFICE, VIA
AMAJUBA TECHNOLOGY, TURN LEFT, ENTER SECTION 2 ROAD, VIA AMAJUBA COLLEGE, VIA MAGISTRATES OFFICE AND SAPS STATION, PROCEED
STRAIGHT, VIA IKHWEZI STATION, TURN RIGHT AT ASIPHEPHE ROAD, ENTER ALBERT WESSELS ROAD, VIA AMABHODINI PROCEED STRAIGHT, VIA
PROTECTION SERVICES, TURN RIGHT, ENTER ALLEN STREET, PROCEED STRAIGHT, TURN LEFT AT KIRKLAND STREET, TURN RIGHT AT
VOORTREKKER STREET, PROCEED ACROSS TERMINAL STREET, ENTER NEWCASTLE APPROVED TAXI RANK AND RETURN WITH SAME ROUTE TO
MADADENI SECTION.

12.4

2100F52207J510057625 - NEWCASTLE (MADADENI 6) TO VRYHEID FROM NEWCASTLE TAXI RANK IN NEWCASTLE PROCEED STRAIGHT ACROSS TERMINUS STREET, INTO VOORTREKKER STREET, TURN LEFT AT KIRKLAND STREET, TURN RIGHT AT ALLAN STREET (MAIN STREET) PROCEED STRAIGHT VIA ARBOR PARK SUBURBS, TURN LEFT ENTER NI ROAD PROCEED STRAIGHT, TURN RIGHT INTO P483 PROCEED STRAIGHT TURN LEFT AT CAVERN ROBOT TO (PICK UP POINT) SECTION 6 RETURN THE SAME ROAD TO CAVERN ROBOT, TURN LEFT AT ROBOT, ENTER P483 ROAD, VIA OSIZWENI TO UTRECHT, TURN RIGHT AT UTRECHT ROAD INTERSECTION ENTER R34 ROAD PROCEED.

12.5

2100F52202EN10057626 - NEWCASTLE TO ESTCOURT FROM NEWCASTLE APPROVED TAXI RANK, TURN RIGHT AT VOORTREKKER, TURN LEFT TO KIRKLAND STREET, TURN RIGHT ENTER ALLEN STREET, TURN RIGHT TO N11, TURN LEFT TO HELPMEKKAR, TURN TO PETERS ROAD, TURN RIGHT TO COLENSE ROAD, TURN LEFT TO R103, ENTER ALEXANDRA ROAD, TURN RIGHT TO HARDING STREET ENTER APPROVED ESTCOURT TAXI RANK. RETURN WITH THE SAME ROUTE TO NEWCASTLE.

12.6

2100F52100BF10057627 - NEWCASTLE TO LADYSMITH.
FROM NEWCASTLE APPROVED TAXI RANK PROCEED ACROSS TERMINUS STREET ENTER VOORTREKKER STREET TURN LEFT AT KIRKLAND STREET, TURN RIGHT ENTER ALLEN STREET, TURN RIGHT TO N11 JOIN CRAWCHAW STREET, TURN LEFT ENTER LADYSMITH APPROVED TAXI RANK RETURN WITH THE SAME ROUTE TO NEWCASTLE.

12.7

2100F522068T10057628 - NEWCASTLE TO PITERMARITZBURG.
FROM NEWCASTLE APPROVED TAXI RANK PROCEED ACROSS TERMINUS STREET, ENTER VOORTREKKER STREET, TURN LEFT TO KIRKLAND
STREET, TURN RIGHT ENTER ALLEN STREET, TURN LEFT TO N11, TURN LEFT TO HELPMEKKAR ROAD, TURN RIGHT TO PETERS ROAD THROUGH
INDUSTRIAL, TURN RIGHT TO COLENSO ROAD, TURN RIGHT TON3, TURN LEFT TO CHURCH STREET, TURN LEFT TO EAST STREET ENTER
PIETERMARITZBURG APPROVED TAXI RANK. RETURN WITH THE SAME ROUTE TO NEWCASTLE.

12.8

2202BR2202BR00057631 - MADADENI TO ALL SECTIONS FROM MADADENI SHOPRITE SHOPPING CENTRE TO ALL SECTIONS WITHIN MADADENI TOWNSHIP. PICK AND DROP TO AND FROM AND TURN TO MADADENI SHOPRITE SHOPPING CENTRE.

12.9

2202BQ2100F500057632 - NEWCASTLE TAXI RANK TO NEWCASTLE TOWNLANDS
FROM TAXI RANK INTO TERMINUS STREET TURN LEFT AT VOORTREKKER STREET TURN LEFT INTO KIRKLAND STREET, TURN LEFT INTO ALLEN
STREET, PROCEED STRAIGHT TURN RIGHT AT DRAKENSBURG DRIVE PROCEED STRAIGHT, VIA MONTE VISTA, TURN LEFT INTO AQUAMARINE DRIVE,
TURN RIGHT INTO AMETHYST ROAD PROCEED STRAIGHT TURN RIGHT AT DRAKENSBURG DRIVE, TURN LEFT INTO VICTORIA ROAD PROCEED
STRAIGHT VIA AMAJUBA LODGE, CHECKERS SHOPPING CENTRE, TURN RIGHT AT ROBOT INTO ALLEN STREET PICK AND DROP TO AND FROM. RETURN WITH SAME ROUTE TO NEWCASTLE TAXI RANK



LGKZNG43-2023-JAN

**REGION: ALL** 

#### 2100F58100MX10057650 - NEWCASTLE TO WITBANK 12.10

FROM NEWCASTLE TAXI RANK EXIT WITH VOLTREKKER STREET AND TURN LEFT TO 34 KIRKLAND STREET AND TURN LEFT INTO 31 ALLEN STREET ENTER VOLKRUST WITH LAINGSNEK STREET TO AMESFOORT N.11 ENTER WITH SCHEOING STREET TURN LEFT TO SYBRAND VAN NIE KERK STREET R39 TO MARGEZON ENTER WITH R39 TURN RIGHT TO R17 TURN LEFT TO R39 TO BETHAL ENTER WITH R545 CHURCH STREET TURN RIGHT WITH CLER STREET TURN LEFT TURN LEFT TO PROVINCIAL ROAD TO WITBANK ENTER WITH PROVINCIAL STREET TURN RIGHT TO VOLKTREKER STREET TURN LEFT TO EADIE STREET IN WITBANK TO APPROVED WITBANK TAXI RANK AND RETURN.

#### 2100F57100LX10057655 - NEWCASTLE TO VREDE 12.11

FROM NEWCASTLE TAXI RANK EXIT WITH VOLKTREKKER STREET TURN LEFT TO 34 KIRKLAND STREET TURN LEFT TO 31 ALLEN STREET AND TURN LEFT TO VREDE AND TURN RIGHT TO R543 TURN LEFT WITH KERK STREET AND TURN RIGHT WITH CILLERS STREET TO APPROVED VREDE TAXI RANK AND RETURN USING THE SAME ROUTE.

#### 2100F571005R10057656 - NEWCASTLE TO FRANKFORT 12.12

FROM NEWCASTLE TAXI RANK EXIT WITH VOORTREKKER STREET AND TURN LEFT TO 34 KIRKLAND STREET AND TURN LEFT TO 31 ALLEN STREET AND TURN LEFT TO ROAD R34 TURN RIGHT TO R103 AND TURN LEFT TO R34 ENTER WITH BACK STREET FRANKFORT WITH RIGHT AND TURN RIGHT NAMAHADI STREET ENTER INTO APPROVED TAXI RANK IN FRANKFORT AND RETURN USING THE SAME ROUTE.

#### 12.13

2202BR2100F500057612 - MADADENI (LIBRARY) TO NEWCASTLE
FROM MADADENI LIBRARY AND COMMUNITY HALL, TURN LEFT INTO BEER WHOLESALE, TURN RIGHT AT ROBOT, AND PROCEED TO AMAJUBA
COLLEGE, MAGISTRATE OFFICE. OR FROM MADADENI LIBRARY, TURN RIGHT TO ROAD INTERSECTION BETWEEN SECTION 2 AND 3, TURN LEFT TO
KWASBALI TAVERN (BETWEEN 2 AND 3), TURN LEFT METHODIST CHUNCH, PROCEED TO SECTION 1 CLINIC, KHUZANI SHOPPING CENTRE, PROCEED
STRAIGHT TO BP GARAGE, AMAJUBA DISTRICT MUNICIPALITY OFFICE, IKHWEZI SECTION/POLICE STATION, TURN RIGHT AT ROBOT, TURN RIGHT TO
INGAGANE ROAD INTERSECTION. TURN RIGHT AT THE ROBOT CROSSING INGAGANE RIVER TO MATUKUSA NEW TOWNSHIP AT KEYWAY MOTORS
(MATUKUSA) ROBOT PROCEED STRAIGHT TO RAILWAY STATION KARBOCHEM. TURN LEFT ENTER ROAD N11 AND RIGHT INTO ALLEN STREET TO
NEWCASTLE INTO ARBOR PARK TOWN HOUSES, PROCEED ON ALLEN STREET ENTER NEWCASTLE. TURN LEFT AT KIRKLAND STREET, TURN RIGHT
AT VOORTREKKER STREET PROCEED ACROSS TERMINUS STREET ENTER APPROVED NEWCASTLE TAXI RANK. RETURN WITH THE SAME ROUTE TO MADADENI TOWNSHIP

2202BR2100F500057613 - MADADENI (HIGH SCHOOL) TO NEWCASTLE
FROM MADADENI HIGH SCHOOL, TURN RIGHT AT EMATSHENI AMHLOPHE TO ENYOKENI SECTION 3, TURN LEFT VODACOM CONTAINERS TO
BHEKUKUPHIWA RESTAURANT, LEFT AT EHASHINI STOP TO ST JOHN CHURCH, TURN RIGHT TOWARDS SHOPRITE CENTRE, RIGHT AT CLINIC NO.7,
TO KWASBALI TAVERN, TURN LEFT AT METHODIST CHURCH, TO CLINIC NO.1 AT SECTION 1 TO SECTION1, TURN LEFT AT BY GARAGE, TO AMAJUBA
MUNICIPALITY OFFICE, INTO IKHWEZI SECTION, TO MADADENI POLICE STATION, TURN RIGHT AT ROBOT, RIGHT AT INGAGANE INTERSECTION
ROBOT, ENTER ROAD 0483 FROM UTRECHT, OSIZWENI TO NEWCASTLE, TURN RIGHT AT KEYWAY MOTORS TO EMABHODI, PROTECTION SERVICE
TURN ENTER RIGHT ALLEN STREET AT KEYWAY MOTORS PROCEED STRIGHT, INTO RAILWAY STATION, KARBOCHEM OFF-RAMP TURN LEFT ENTER
N11, TURN RIGHT AT ALLEN STREET TO NEWCASTLE, PROCEED ON ALLEN STREET, TURN LEFT AT KIRKLAND STREET, TURN RIGHT AT
VOORTREKKER STREET, PROCEED ACROSS TERMINUS STREET ENTER APPROVED NEWCASTLE TAXI RANK. RETURN WITH SAME ROUTE TO MADADENI TOWNSHIP

#### ALTERNATE: BOUTE

STARTING POINT SAME AS ABOVE BUT AT KEYWAY MOTORS PROCEED STRAIGHT, TO RAILWAY STATION, TO KARBOCHEM OFF-RAMP, TURN LEFT ENTER N11, TURN RIGHT AT ALLEN STREET TO NEWCASTLE, PROCEED STRAIGHT INTO ARBOR PARK SUBURBS PROCEED ALONG TERMINUS STREET ENTER NEWCASTLE APPROVED TAXI RANK. RETURN SAME ROUTE TO MADADENI TOWNSHIP.

#### 12.15 2202BR2100F500057616 - MADADENI (KWAMSIMANGO) TO NEWCASTLE

2202BR2100F500057616 - MADADENI (KWAMSIMANGO) TO NEWCASTLE FROM BREWERY (SORGHUM BEER) TOWN MILES TAVERN (KWAMSIMANGO), TURN LEFT AT BREWERY, VIA ITHALA INDUSTRIAL SITE AT SECTION 6, TURN RIGHT ACROSS ROAD MOYOMUHLE TAXI RANK, TURN RIGHT AT KWADLAMINI CORNER HOUSE BETWEEN HOSPITAL AND SECTION 6, PROCEED STRAIGHT, TURN LEFT ZENZELE SHOPPING CENTER AT SECTION 5, PROCEED BETWEEN SECTIONS AND MADADENI HOSPITAL. TURN RIGHT AT ROAD INTERSECTION SHORT HOMES, VIA CRIPPLE CENTRE VIA EDUCATION (OFFICE CIRCUIT OFFICE) ROAD BETWEEN SECTIONS 5 OPENING VELD, VIA AMAJUBA TECHNOLOGY CENTRE, LEFT ENTER ROAD FROM OLD KZT DEPOT, BEER WHOLESALER, VIA AMAJUBA COLLEGE, VIA MAGISTRATE OFFICE PROCEED STRAIGHT TO INGAGANE RIVER, VIA MATUKUSA NEW TOWNSHIP. AT KEWAY MOTORS (MATUKUSA) ROBOT PROCEED STRAIGHT VIA RAILWAY STATION, KARBOCHEM, TURN LEFT ENTER ROAD N11 AND RETURN RIGHT INTO ALLEN STREET TO NEWCASTLE, VIA ARBOR PARK TOWN HOUSES, PROCEED ON ALLEN STREET ENTER ROAD NEWCASTLE, TURN LEFT AT KIRKLAND STREET, TURN RIGHT AT VOORTREKKER STREET, PROCEED ACROSS TERMINUS ENTER APPROVED NEWCASTLE, TURN LEFT AT KIRKLAND STREET, TURN RIGHT AT VOORTREKKER STREET, PROCEED ACROSS TERMINUS ENTER APPROVED NEWCASTLE, TURN LEFT AT KIRKLAND STREET, TURN RIGHT AT VOORTREKKER STREET, PROCEED ACROSS TERMINUS ENTER APPROVED NEWCASTLE, TURN LEFT AT KIRKLAND STREET, TURN RIGHT AT VOORTREKKER STREET,

#### 12.16 2202BR2202BR00057621 - MADADENI TO MADADENI (SIBHASHA KILBARCHAN)

FROM NEWCASTLE TAXI RANK, TURN LEFT INTO TERMINUS STREET, TURN RIGHT AT VOORTREKKER STREET, TURN LEFT AT KIRKLAND STREET, AND TURN RIGHT AT ALLEN STREET.

#### ALTERNATIVE.

FROM NEWCASTLE TAXI RANK, TURN RIGHT AT TERMINUS STREET, TURN LEFT AT SUTHERLAND STREET, TURN LEFT AT HOSPITAL VIA PROVINCIAL HOSPITAL NEWCASTLE PRISON TURN RIGHT INTO ALLEN STREET, PROCEED TURN RIGHT INTON11 LADYSMITH ROAD, TURN RIGHT TO INDIAN VILLAGE RETURN SAME ROUTE ACROSS N11, LEFT INTO KILBARCHEN VILLAGE, TURN LEFT AT 4TH AVENUE RETURN SAME ROUTE TURN LEFT INTO INGAGANE ROAD, TURN LEFT TO KILBARCHEN GOLF CLUB RETURN SAME ROUTE TURN LEFT, AT BUTHELEZI STREET VIA OLD POWERSTATION. PROCEED STRAIGHT INTO INGAGANE TOWNSHIP TURN LEFT INTO INGAGANE CLUB INTO 3RD AVENUE AT INGAGANE TOWNSHIP OFFICE RETURN WITH SAME ROUTE TO MADADENI.

ROUTE FROM NEWCASTLE TAXI RANK PROCEED ACROSS TERMINUS STREET, TURN LEFT AT VOORTREKKER STREET, TURN RIGHT AT KIRKLAND STREET, PROCEED STRAIGHT TURN LEFT AT SUTHERLAND STREET VIA PICK N PAY SHOPPING CENTER VIA TECHNIKON SA. TURN LEFT AT HOSPITAL STREET PROCEED STRAIGHT TURN RIGHT ALLEN STREET VIA ARBOO PARK SUBURB, TURN LEFT ENTER N11 TURN RIGHT INTO P483 ROAD TO MADADENI, OSIZWENI AND UTRECHT, TURN RIGHT KARBOCHEM VIA KARBOCHEM PROCEED STRAIGHT VIA ROY POINT CEMETERY, PROCEED STRAIGHT ENTER VEZIBUHLE SETTLEMENT (KNOWN AS EMPONGPONGWENI) RETURN WITH THE SAME ROUTE TO NEWCASTLE APPROVED TAXI RANK. ALTERNATIVE TO ROUTE 11TURN RIGHT TO BALLANGEIGCH AND RETURN AND TURN LEFT TO VEZIBUHLE.



LGKZNG43-2023-JAN

**REGION: ALL** 

12.17

2202BR2202BS00057622 - MADADENI TO OSIZWENI
FROM MADADENI TO OSIZWENI TOWNSHIP FROM MAGISTRATE OFFICE, MADADENI TOWNSHIP, TURN LEFT ENTER ROAD BETWEEN SECTION 2 AND
MUNICIPALITY OFFICES. TURN RIGHT AT BP GARAGE PROCEED STRAIGHT VIA IMBONGOLWENI CHURCH, VIA KHUZANI SHOPPING CENTRE VIA
METHODIST CHURCH. SECTIONS 1 PROCEED STRAIGHT AT FOUR WAY STOP ON ROAD BETWEEN RIVERSIDE HOUSES AND SECTION 3 TURN RIGHT
AT KWAMABOYA. VIA EHASHINI STOP. VIA ST HOHN CHURCH, TURN RIGHT AT CHECKERS SHOPPING CENTER VIA CLINIC SECTION 3, TURN LEFT AT
CLINIC, AND PROCEED VIA MADADENI LIBRARY, VIA BEER WHOLESALE DEPORT, VIA MAZIBUYE TESTING STATION. PROCEED STRAIGHT, AT
ZENZELE SHOPPING CENTER, TURN RIGHT AND TURN LEFT VIA MADADENI HOSPITAL ROAD BETWEEN SECTION 6 AND MADADENI HOSPITAL, TURN
LEFT AT AMAZULU HIGH SCHOOL, TURN RIGHT AT ROAD INTERSECTION (ROAD BETWEEN SECTION 6 AND SECTION), VIA MADODA SHOPPING
ENTERPRISE, TURN RIGHT AT MADADENI BREWERY VIA MOYOMUHLE TAXI RANK, TURN LEFT AT THE ROBOT ENTER ROAD TO OSIZWENI AND
UTRECHT VIA NINE MILE STOP, VIA BLAAUBOSCH AREA, TURN RIGHT AT EMPANGENI, TURN LEFT ENTER OSIZWENI TOWNSHIP (SOUTH), PROCEED
STRAIGHT VIA OHUBIMFUNDO S. P. SCHOOL AND VIA XOLANI HIGHS TOHOOL TURN RIGHT AT KWAMASHU STOP, TURN LEFT AT MPHAZIMA
RESTAURANT AND HLANGANANI SHOPPING CENTRE, PROCEED STRAIGHT, TURN RIGHT AT ROAD INTERSECTION VIA OSIZWENI BUSINESS ARE, VIA
POST OFFICE (OSIZWENI) AND S.A.P.S. STATION, TURN LEFT PROCEED STRAIGHT TO TOP TANK, TURN LEFT KWAMBHOKO (SAND SUPPLY DEPORT)
VIA LONG HOMES HOUSING, TURN RIGHT AT MATSHEKETSHENI SECTION, VIA KWA BOB SHOPPING CENTRE, AND MASKOPHASINI, TURN LEFT AT
DEPOT. ON THE THIRD ROAD FROM KHUZANI SHOPPING CENTRE, TURN RIGHT VIA KWAMASHUANS SHOPPING CENTER, TURN RIGHT AT KWA
VILAKAZI CORNER HOUSING, TURN RIGHT AT MATSHEKETSHENI SECTION, VIA KWA BOB SHOPPING CENTRE, AND MASKOPHASINI, TURN LEFT AT
DEPOT. ON THE THIRD ROAD FROM KHUZANI SHOPPING CENTRE, TURN RIGHT VIA KWAMASHUA SHOPPING CENTER, TURN RIGHT AT KWA
VILAKAZI CORNER HOUSING, TURN RIGHT AT MATSHEKETSHENI SECTION, V

12.18 2202BB2100E500057624 - MADADENI TO NEWCASTI E

> FROM P1 SECTION 7(P) PROCEED STRAIGHT TO KWAMAKHULUKHULU SUPERMARKET, TURN LEFT AT THE CORNER PROCEED STRAIGHT, TURN FROM P1 SECTION 7(P) PROCEED STRAIGHT TO KWAMAKHULUKHULU SUPERMARKET, TURN LEFT AT THE CORNER PROCEED STRAIGHT, TURN RIGHT ENGULUBENI OR KUSAKUSA ENTER M-SECTION 7, VIA EYAKHO SHOPPING COMPLEX PROCEED STRAIGHT VIA EKHAMDUZE STORE, TURN LEFT AT LOKOTHWAYO BRICK & TILE SUPPLY, TURN RIGHT AT EKHAMDUZELIQUOR STORE ENTER L SECTION PROCEED, STRAIGHT TURN RIGHT, AT INTERSECTION, ENTER ROAD BETWEEN SECTION 7 (LO AND SECTION 6, TURN LEFT PROCEED STRAIGHT, VIA AMAZULU HIGH SCHOOL, TURN LEFT AT EYETHU MOTORS SPARES. PROCEED STRAIGHT ON ROAD BETWEEN MADADENI HOSPITAL AND SECTION 6, TURN LEFT AT ZENZELE SHOPPING CENTRE ROAD BETWEEN SECTION 5 MADADENI HOSPITAL, PROCEED STRAIGHT TURN RIGHT ENTER ROAD SECTION 5 AND OPEN VELD, VIA CRIPPLE CENTRE, VIA CIRCUIT OFFICE, VIA AMAJUBA TECHNOLOGY CENTRE PROCEED STRAIGHT TURN LEFT, VIA AMAJUBA COLLEGE, VIA MAGISTRATES OFFICE, VIA MADADENI PODLICE STATION PROCEED STRAIGHT ACROSS ROBOT, TURN RIGHT ON P483 ROAD, TO NEWCASTLE, VIA EMABHODINI PROCEED STRAIGHT VIA ENGINE GRARGE, PROCEED STRAIGHT ENTER ALBERT WESSELS DRIVE, VIA EMABHODINI PROCEED STRAIGHT VIA ENGINE GRARGE, PROCEED STRAIGHT ACROSS 4 WAY STOP TURN RIGHT AT ROBOT INTO FARADAY STREET, VIA KADBRO VEHICLE TESTING ENTER HARDWICK STREET, TURN OR PROCEED STRAIGHT, VIA VLAM CRESCENT TURN RIGHT AT HARDWICK STREET PROCEED STRAIGHT, TURN LEFT. ALLEN STREET PROCEED STRAIGHT, TURN LEFT ALIEN STREET PROCEED STRAIGHT, TURN LEFT ALIEN STREET PROCEED STRAIGHT, TURN LEFT ALIEN STREET PROCEED STRAIGHT, TURN LEFT ALIEN STREET PROCEED STRAIGHT, TURN LEFT ALIEN STREET PROCEED STRAIGHT, TURN LEFT ALIEN STREET PROCEED STRAIGHT, TURN LEFT APPROVED NEWCASTLE TAXI RANK. RETURN SAME ROUTE TO P1 SECTION?.

2100F58201I410057634 - NEWCASTLE TO PIET RETIEF

2100F98201141005/634 - NEWCASTLE TO PIET HETTER
FROM NEWCASTLE TAXI RANK ENTER TERMINUS STREET, TURN RIGHT AT VOORTREKKER STREET, TURN LEFT INTO ALLEN STREET PROCEED
STRAIGHT. TURN LEFT AT KIRKLAND STREET, TURN LEFT INTO ALLEN STREET PROCEED STRAIGHT, TURN LEFT NEAR RTI OFFICE ROAD PROCEED
STRAIGHT TO CHARLESTOWN ENTER LANGS NEL STREET AT VOLKRUST PROCEED STRAIGHT, TURN RIGHT AT DE KOCK STREET INTO R543,
PROCEED STRAIGHT TO VUKUZAKHE TOWN SHIP PROCEED ALONG R543 ENTER VAN REBECK STREET AT WAKKERSTROOM, TURN LEFT AT KRUGER STREET PROCEED STRAIGHT THROUGH WAKKERSTROOM ENTER R54 PROCEED STRAIGHT VIA DUIKERS DORP (MABLOLA)

12.20

2100F52207GY10057636 - NEWCASTLE TO NQUTU
FROM APPROVES TAXI RANK IN NEWCASTLE PROCEED STRAIGHT ACROSS TERMINUS STREET INTO VOORTREKKER STREET, TURN LEFT AT
KIRKLAND STREET, TURN RIGHT AT ALLEN STREET PROCEED STRAIGHT, VIA ARBOR PARK SUBURB, TURN LEFT ENTER N11 ROAD THEN TURN
RIGHT INTO P483 ROAD VIA OSIZWENI ROAD TO UTRECHT, TURN RIGHT AT UTRECHT ROAD INTERSECTION ENTER R34 ROAD. PROCEED STRAIGHT AT BLOOD RIVER CROSSROAD PROCEED ACROSS R33 ROAD ENTER P54 ROAD TO NQUTHU APPROVED TAXI RANK DESTINATION, RETURN SAME ROUTE TO NEWCASTLE.

2202BQ2207J810057637 - NEWCASTLE TO PAULPIETERSBURG 12.21

ZZOZBUZZO/JG 1003/637 - NEWCASTLE TO FAULFIELERSBUNG
FROM NEWCASTLE TAXI RANK, PROCEED STRAIGHT ACROSS TERMINUS STREET INTO VOORTREKKER STREET PROCEED STRAIGHT, TURN LEFT AT
KIRKLAND STREET, TURN RIGHT AT ALLEN STREET PROCEED STRAIGHT VIA ARBOR PARK SUBURB, TURN LEFT ENTER N11 ROAD PROCEED
STRAIGHT, TURN RIGHT INTO P483 VIA OSIZWENI TO UTRECHT, TURN RIGHT AT UTRECHT ROAD INTERSECTION ENTER R34 ROAD PROCEED
STRAIGHT, TURN LEFT AT BLOOD RIVER ENTER R33 ROAD AND R34 PROCEED STRAIGHT TO VRYHEID, TURN LEFT AT STILWATER BP GARAGE
PROCEED STRAIGHT ENTER R33 ROAD TO PAULPIETERSBURG TURN RIGHT AT KRUGER STREET PROCEED STRAIGHT ENTER PAULPIETERSBURG TAXI RANK, RETURN SAME ROUTE TO NEWCASTLE

12.22

2100F57207DR10057654 - NEWCASTLE TO MEMELSDORP FROM NEWCASTLE TAXI RANK EXIT VOLTREKKER STREET TURN LEFT TO 34 KIRK STREET TURN LEFT TO31 ALLEN STREET AND TURN LEFT TO ROAD R34 TO MEMEL TURN RIGHT WITH EELIFEES STREET TO APPROVED MEMELSDORP TAXI RANK AND RETURN USING THE SAME ROUTE.

K2NPR32000882OL98657 - MADADENI TO NEWCASTLE MALL

FROM MADADENI TOWNSHIP IN SECTION 7 ALONG BHUNGANE ROAD PROCEED TO MBALENHLE TRADING STORE, AND RETURN ALONG BHUNGANE STREET, RIGHT TO MP 1, PICK AND DROP, RIGHT TO MP1 STREET, PICK AND DROP, LEFT TO UNNAMED STREET, PICK UP PASSENGERS, RIGHT TO MM1 STREET, PICK UP PASSENGERS, RIGHT TO UNNAMED STREET PICK UP PASSENGERS, RIGHT TO UNNAMED STREET PICK UP PASSENGERS, RIGHT TO UNNAMED STREET PICK UP PASSENGERS, RIGHT TO UNNAMED STREET, PICK UP PASSENGERS, RIGHT TO MR15 STREET, PICK UP PASSENGERS, RIGHT TO APARINCE MANGOSUTHU BUTHELEZI ROAD, LEFT TO PRINCE SHINGANGE ROAD, PICK UP PASSENGERS, RIGHT TO NKOSI BHAMBATHA ROAD, LEFT TO DR. F MDLALOSE STREET, LEFT TO AMAJUBA ROAD, PASS BP PETROL STATION, PASS AMAJUBA DISTRICT MUNICIPALITY OFFICES, RIGHT TO DR. MANDELA ROAD, RIGHT TO PASS, PASS KWAMATHUKUZA, PICK AND DROP, LEFT TO N11, RIGHT TO ALLEN STREET, LEFT TO OAK STREET, LEFT TO NEWCASFLE MALL RAXI RANK AND RETURN ON THE SAME ROUTE TO MADADENI.



LGKZNG43-2023-JAN

**REGION: ALL** 

Gazette Number: LGKZNG43-2023-JAN

**Existing Licence Holder Address:** 

Application Number: APP0148957

3) Applicant: PP TSOTETSI ID NO. 5808185650083

Association: MADADENI TAXI OWNERS ASSOCIATION

**Existing Licence Holder:** NOT APPLICABLE **ID NO.** NOT APPLICABLE 5)

Type of application: NEW OPERATING LICENCE 7)

Vehicle Type: MINIBUS 9)

Region: AMAJUBA 11)

Operating Licence Number: LGKZN0103000871 8)

2951

2)

4)

6)

1 X 15 (SEATED) + 0 (STANDING) 10)

Applicant Address:

NOT APPLICABLE

MADADENI KWAZULU- NATAL

12.1

2202BR2100F500057617 - MADADENI (KWANYEMBE) TO NEWCASTLE
FROM N SECTION TAXI RANK KWANYEMBE, TURN RIGHT ENTER P SECTION ENTER ROAD FROM P1 STOP, VIA POST BOX, TURN LEFT AT STAFFORD
CLINIC OR RIGHT. TURN RIGHT ENTER M SECTION. TURN RIGHT AT ROAD INTERSECTION VIA DEDANGIFUNDE HIGH SCHOOL, TURN LEFT
MUZIKAYISE JUNIOR PRIMARY, TURN RIGHT ENTER L SECTION STRAIGHT TURN LEFT ON ROAD BETWEEN SECTION 7 AND SECTION 6 TO MADADENI
BREWERY VIA VIRGINIA SUPERMARKET, VIA MADADENI LIGHT INDUSTRIES, VIA BINDA HARDWARE MOYOMUHLE TAXI RANK AND COMMUNITY
CENTRE. AT ROBOT TURN RIGHT ENTER MAIN ROAD P483 FROM NEWCASTLE TO OSIZWENI, BUFFALO FLATS AND UTRECHT TO NEWCASTLE AT
INGAGANE ROBOT CROSS-OVER INGAGANE RIVER TURN LEFT AT KEYWAY MOTORS ROBOT INTO ASIPHEPHE ROAD ENTER ALBERT WESSELS
ROAD. VIA LIGHT AND TEXTILE INDUSTRIES EMABHODINI TO NEWCASTLE VIA PROTECTION SERVICE TURN RIGHT ALLEN STREET PROCEDED TURN
LEFT AT KIRKLAND STREET, TURN RIGHT AT VOORTREKKER STREET PROCEED ACROSS TERMINUS STREET, ENTER APPROVED NEWCASTLE TAXI
RANK. RETURN WITH SAME ROUTE TO MADADAENI TOWNSHIP.

12.2

2202BQ2100F500057632 - NEWCASTLE TAXI RANK TO NEWCASTLE TOWNLANDS
FROM TAXI RANK INTO TERMINUS STREET TURN LEFT AT VOORTREKKER STREET TURN LEFT INTO KIRKLAND STREET, TURN LEFT INTO ALLEN
STREET, PROCEED STRAIGHT TURN RIGHT AT DRAKENSBURG DRIVE PROCEED STRAIGHT, VIA MONTE VISTA, TURN LEFT INTO AQUAMARINE DRIVE,
TURN RIGHT INTO AMETHYST ROAD PROCEED STRAIGHT TURN RIGHT AT DRAKENSBURG DRIVE, TURN LEFT INTO VICTORIA ROAD PROCEED
STRAIGHT VIA AMAJUBA LODGE, CHECKERS SHOPPING CENTRE, TURN RIGHT AT ROBOT INTO ALLEN STREET PICK AND DROP TO AND FROM.
RETURN WITH SAME ROUTE TO NEWCASTLE TAXI RANK.

12.3 2100F52202BQ00057662 - NEWCASTLE TO NORMANDEEN

FROM NEWCASTLE TAXI RANK EXIT WITH TERMINUS STREET TURN LEFT WITH SUTHERLAND STREET TURN RIGHT WITH SCOTT STREET TO LENNOXTON WITH ROAD P39 TO NORMANDIEN PICK AND DROP RETURNING USING SAME ROUTE.

2202BR2202BS00057622 - MADADENI TO OSIZWENI 12.4

FROM MADADENI TO OSIZWENI TO OSIZWENI
FROM MADADENI TO OSIZWENI TOWNSHIP FROM MAGISTRATE OFFICE, MADADENI TOWNSHIP, TURN LEFT ENTER ROAD BETWEEN SECTION 2 AND
MUNICIPALITY OFFICES. TURN RIGHT AT BP GARAGE PROCEED STRAIGHT VIA IMBONGOLWENI CHURCH, VIA KHUZANI SHOPPING CENTRE VIA
METHODIST CHURCH. SECTIONS 1 PROCEED STRAIGHT AT FOUR WAY STOP ON ROAD BETWEEN RIVERSIDE HOUSES AND SECTION 3 TURN RIGHT METHODIST CHURCH. SECTIONS 1 PROCEED STRAIGHT AT FOUR WAY STOP ON ROAD BETWEEN RIVERSIDE HOUSES AND SECTION 3 TURN RIGHT AT KWAMABOYA. VIA EHASHINI STOP. VIA ST HOHN CHURCH, TURN RIGHT AT CHECKERS SHOPPING CENTER VIA CLINIC, SECTION 3, TURN LEFT AT CLINIC, AND PROCEED VIA MADADENI LIBRARY, VIA BEER WHOLESALE DEPORT, VIA MAZIBUYE TESTING STATION. PROCEED STRAIGHT, AT ZENZELE SHOPPING CENTER, TURN RIGHT AND TURN LEFT VIA MADADENI HOSPITAL ROAD BETWEEN SECTION 6 AND MADADENI HOSPITAL, TURN LEFT AT AMAZULU HIGH SCHOOL, TURN RIGHT AT DOAD INTERSECTION (ROAD BETWEEN SECTION 6 AND SECTION7), VIA MADDDA SHOPPING ENTERPRISE, TURN RIGHT AT MADADENI BREWERY VIA MOYOMUHLE TAXI RANK, TURN LEFT AT THE ROBOT ENTER ROAD TO OSIZWENI AND UTRECHT VIA NINE MILE STOP, VIA BLAAUBOSCH AREA, TURN RIGHT AT EMPANGENI, TURN LEFT ENTER OSIZWENI TOWNSHIP (SOUTH), PROCEED STRAIGHT VIA QHUBIMFUNDO S. P. SCHOOL AND VIA XOLANI HIGH SCHOOL. TURN RIGHT AT KWAMASHU STOP. TURN LEFT AT MPHAZIMA RESTAURANT AND HLANGANANI SHOPPING CENTRE, PROCEED STRAIGHT, TURN RIGHT AT ROAD INTERSECTION VIA OSIZWENI BUSINESS ARE, VIA POST OFFICE (OSIZWENI) AND S.A.P.S. STATION, TURN LEFT PROCEED STRAIGHT TO TOP TANK, TURN LEFT KWAMBHOKO (SAND SUPPLY DEPORT) VIA LONG HOMES HOUSING, TURN RIGHT AT MATSHEKETSHENI SECTION, VIA KWA BOB SHOPPING CENTRE, AND MASKOPHASINI, TURN LEFT AT DEPOT. ON THE THIRD ROAD FROM KHUZANI SHOPPING CENTRE, TURN RIGHT VIA KWAMAKHANYA SHOPPING CENTER, TURN RIGHT AT KWA KAKALASPAN AREA (RURAL AREA) VIA MILLENNIUM CASH STORE. EMPOMPINI RETURN SAME ROUTE TO MADADENI TOWNSHIP.

2202BQ2202BQ00057642 - NEWCASTLE TO DANNHAUSER 12.5

IZZUZDUZZUZDUJUJO 1042 - INEWCAS I LE IU DAINNHAUSEH
FROM NEWCASTLE TAXI RANK ENTER TERMINUS STREET, TURN LEFT AT VOORTREKKER STREET TURN LEFT KIRKLAND STREET, TURN RIGHT INTO
ALLEN STREET PROCEED STRAIGHT TO ARBOR PARK SUBURB, TURN RIGHT INTO N11 ROAD PROCEED STRAIGHT TO BALLENGICH TURN LEFT INTO
R621 ROAD TO SKOBARIN SETTLEMENT PROCEED STRAIGHT TURN RIGHT ENTER DANNHAUSER TOWN TURN LEFT TO DANNHAUSER APPROVED
TAXI RANK, RETURN WITH SAME ROUTE TO NEWCASTLE.

2)



## **GAZETTE**

LGKZNG43-2023-JAN

**REGION: ALL** 

Gazette Number: LGKZNG43-2023-JAN

Application Number: APP0148961

3)

Applicant: JA NDABA ID NO. 7908075739083 Association: BERGVILLE TAXI ASSOCIATION

**Existing Licence Holder:** NOT APPLICABLE **ID NO.** NOT APPLICABLE 5)

Type of application: NEW OPERATING LICENCE 7)

9) 11) Region: UTHUKELA

12.1

Vehicle Type: MINIBUS

**Applicant Address:** P.O BOX 397 BERGVILLE 4)

Existing Licence Holder Address: NOT APPLICABLE 6)

Operating Licence Number: NOTAVAILABLE 8)

1 X 15 (SEATED) + 0 (STANDING) 10)

2202ER2202ER00047770 - NGOBA TO BERGVILLE
FROM NGOBA TAXI RANK PROCEED STRAIGHT WITH P388 AND TURN INTO P394 AND TURN LRFT INTO P10-2 TURN LEFT TO P11-1 AND TURN RIGHT
TO WEST STREET AND TURN LEFT INTO BERGVILLE TAXI RANK AND RETURN USING THE SAME ROUTE.



LGKZNG43-2023-JAN

**REGION: ALL** 

Gazette Number: LGKZNG43-2023-JAN

**Existing Licence Holder Address:** NOT APPLICABLE

Application Number: APP0148965

Applicant: SA KUBHEKA 3)

ID NO. 5909220709080
Association: KLIPRIVER TAXI ASSOCIATION

Existing Licence Holder: NOT APPLICABLE 5)

**ID NO. NOT APPLICABLE** 

Type of application: NEW OPERATING LICENCE 7)

Vehicle Type: MINIBUS 9) Region: UTHUKELA

Operating Licence Number: NOTAVAILABLE 8)

**Applicant Address:** 

EZAKHENI

1 X 15 (SEATED) + 0 (STANDING) 10)

2202DH2100BF00051125 - MATIWANESKOP TO LADYSMITH / ILLING ROAD TAXI RANK. 12.1

INBOUND.

11)

FROM VEYISI SCHOOL MATIWANESKOP TAXI RANK, TURN LEFT OR RIGHT INTO D498 ROAD, ALONG D498 ROAD INTO COLLINGSPASS ROAD, ALONG COLLINGS PASS ROAD TURN LEFT INTO NEWCASTLE ROAD N11, ALONG N11 ROAD TURN OFF ELANDSLAAGTE, LOAD AND OFF LOAD AND PROCEED WITH N11 NEWCASTLE ROAD AND TURN OFF ENDAKANE LOAD AND OFF LOAD AND PROCEED WITH NEWCASTLE ROAD AND TURN LEFT INTO THOMPSON ROAD AND TURN INTO ILLING ROAD TAXI RANK.

2)

4)

6)

ALTERNATIVE.

FROM ILLING ROAD TURN RIGHT INTO ALFRED STREET, PROCEED AND TURN LEFT INTO CRAWSAW ROAD AND TURN INTO LYELL STREET TAXI RANK.

OUTBOUND.

FROM ILLING ROAD TAXI RANK TURN RIGHT INTO ALFRED STREET PROCEED AND TURN RIGHT INTO NEWCASTLE ROAD. ALTERNATIVELY, FROM ILLING ROAD TAXI RANK TURN RIGHT INTO THOMPSON ROAD AND TURN RIGHT INTO NEWCASTLE ROAD, OFF LOAD AND LOAD AT ENDAKANE AND PROCEED WITH NEWCASTLE ROAD AND TURN LEFT INTO COLLINGS PASS ROAD AND TURN LEFT INTO D498 ROAD AND OFFLOAD AND LOAD ALONG D498 AND TURN LEFT INTO VEYISI SCHOOL, MATICANESKOP TAXI RANK.



LGKZNG43-2023-JAN

**REGION: ALL** 

Application Number: APP0148966

Applicant: ZN RADEBE 3)

ID NO. 7304200756087 Association: KLIPRIVER TAXI ASSOCIATION

**Existing Licence Holder:** NOT APPLICABLE **ID NO.** NOT APPLICABLE 5)

Type of application: NEW OPERATING LICENCE 7)

Vehicle Type: MINIBUS 9)

Region: UTHUKELA 11)

2) Gazette Number: LGKZNG43-2023-JAN

4) **Applicant Address:** P.O BOX 27484 ELANGSLAAGTE LADYSMITH 2900

**Existing Licence Holder Address:** NOT APPLICABLE 6)

**Operating Licence Number: NOTAVAILABLE** 8)

1 X 15 (SEATED) + 0 (STANDING) 10)

12.1 2202DH2202DH00053442 - EZAKHENI TO LADYSMITH/LYELL STREET TAXI RANK ROUTE ONE

IZUZZINIZZUZINIZZUZINIOU033442 - EZAKHENI I O LADYSMI IHILYELL STREET I TAXI RANK ROUTE ONE
A INBOUND: FROM EZAKHENI TAXI RANK AT SHAKA STREET, ALONG SHAKA STREET TURN INTO P325 LOAD AND OFFLOAD, ALONG P325 TURN LEFT
INTO HELPMEKAAR ROAD LOAD AND OFFLOAD INTO DANSKRAAL LOAD AND OFFLOAD, ALONG HELPMEKAAR ROAD TURN LEFT INTO NEWCASTLE
ROAD, TURN LEFT INTO THOMPSON ROAD INTO ILLING ROAD LOAD AND OFFLOAD ALONG ILLING ROAD TURN RIGHT INTO ALFRED STREET TURN
LEFT INTO CRAWSHAW ROAD INTO LYEEL STREET, TURNRIGHT INTO LYELL STREET TAXI RANK.OR PROCEED ALONG ALFRED STREET, TURN LEFT
INTO MURCHISON STREET OFFLOAD ALONG MURCHISON TURN LEFT INTO KING STREET TURN LEFT INTO LYELL STREET AND TURN RIGHT INTO
LYELL STREET TAXI RANK.

B. OUTBOUND: FROM LYELL STREET TAXI RANK TURN LEFT INTO QUEEN STREET,TURN RIGHT INTO LYELL STREET ALONG LYEEL STREET INTO CRASHSHAW ROAD ALONG CRAWSHAW ROAD INTO NEWCASTLE ROAD ALONG NEWCASTLE ROAD TURN RIGHT INTO HELPMEKAAR ROAD ALONG HELPMEKAAR ROAD TURN RIGHT INTO P323 ROAD ALONG P325 ROAD TURN RIGHT INTO SHAKA STREET IN EZAKHENI TAXI RANK

ROUTE TWO A. INBOUND : FROM EZAKHENI D SECTION BUS TERMINUS STIMELA ROAD ALONG STIMELA ROAD TURN LEFT INTO P333 TURN LEFT INTO EZAKHENI INDUSTRIAL AREA(PIETERS)

B. OUTBOUND:USE THE SAME ROUTE AS PER FORWARD ROUTE.



LGKZNG43-2023-JAN

**REGION: ALL** 

1) Application Number: APP0148969

Applicant: SS KUBEKA 3) ID NO. 8912255249086

Association: KLIPRIVER TAXI ASSOCIATION

Existing Licence Holder: NOT APPLICABLE 5)

**ID NO. NOT APPLICABLE** 

Type of application: NEW OPERATING LICENCE

Vehicle Type: MINIBUS 9)

7)

Region: UTHUKELA 11)

2) Gazette Number: LGKZNG43-2023-JAN

4) **Applicant Address:** P.O BOX 4006 **EZAKHENI** 

**Existing Licence Holder Address:** NOT APPLICABLE 6)

8) Operating Licence Number: NOTAVAILABLE

1 X 15 (SEATED) + 0 (STANDING) 10)

12.1 2202DH2100BF00051106 - EZAKHENI TO LADYSMITH/EMNAMBITHI

TURN LEFT INTO D287 ROAD ALONG D287 OFFLOAD AND LOAD, TURN LEFT INTO BEWCASTLE ROAD N11, TURN LEFT INTO DRIEFONTEIN ROAD, TURN LEFT INTO D287 ROAD ALONG D287 OFFLOAD AND LOAD, TURN LEFT OR RIGHT INTO ESIDAKENI BURFORD TAXI RANK.

NB: LOAD AND OFFLOAD AT APPROVED AREAS ONLY.

12.2 2202DH2100BF00051107 - EZAKHENI E SECTION TO PIETERS INDUSTRIAL AREA.

INBOUND.

FROM SECTION E SUPERMARKET, CHIEF LUTHULI STREET TURN LEFT INTO MOSES MABIDA STREET ALONG MOSES MABIDA STREET, ALONG MOSES MADIBA, TURN RIGHT INTO RHOLIHLANHLA ROAD, ALONG RHOLIHLANHLA INTO PIETERS INDUSTRIAL AREA.

OR

FROM SECTION E SUPERMARKET, CHIEF ALBERT LUTHULI STREET, TURN RIGHT INTO MOSES MADIBA STREET, ALONG MOSES MADIBA STREET, TURN LEFT INTO P333 ROAD, ALONG P333 ROAD, INTO PIETERS INDUSTRIAL AREA



LGKZNG43-2023-JAN

**REGION: ALL** 

1) Application Number: APP0148970

Applicant: CL HADEBE 3)

ID NO. 7701015806082

Association: KLIPRIVER TAXI ASSOCIATION

Existing Licence Holder: NOT APPLICABLE 5)

**ID NO. NOT APPLICABLE** 

Type of application: NEW OPERATING LICENCE 7)

Vehicle Type: MINIBUS 9)

Region: UTHUKELA 11)

2) Gazette Number: LGKZNG43-2023-JAN

4) **Applicant Address:** P.O BOX 137 **EZAKHENI** 

**Existing Licence Holder Address:** NOT APPLICABLE 6)

8) Operating Licence Number: NOTAVAILABLE

1 X 15 (SEATED) + 0 (STANDING) 10)

12.1 2202DH2100BF00051106 - EZAKHENI TO LADYSMITH/EMNAMBITHI

FROM APPROVED TAXI RANK AT SECTION E SUPERMARKET, CHIEF LUTHULI STREET TURN RIGHT INTO MOSES MABIDA STREET, TURN LEFT INTO P333 ROAD, TURN RIGHT INTO PIETERS ROAD, TURN LEFT TO HELPMEKAAR ROAD, DANSKRAAL LOAD AND OFFLOAD, PROCEED TO HELPMEKAAR ROAD, TURN LEFT INTO NEWCASTLE ROAD AND TURN LEFT INTO THOMPSON ROAD, ILLING ROAD LOAD AND OFFLOAD, TURN RIGHT INTO ALFRED STREET, TURN LEFT INTO CRAWSHAW ROAD INTO LYELL STREET TURN LEFT INTO LYELL STREET, ALTERNATIVELY, PROCEED ALONG ALFRED STREET TURN LEFT INTO MURCHISON STREET OFFLOAD ALONG MURCHISON AND TURN LEFT INTO KING STEED AND LEFT INTO LYELL STREET AND THE PARK. TURN RIGHT INTO LYELL STREET TAXI RANK.

TURN LEFT INTO D287 ROAD ALONG D287 OFFLOAD AND LOAD, TURN LEFT INTO BEWCASTLE ROAD N11, TURN LEFT INTO DRIEFONTEIN ROAD, TURN LEFT INTO D287 ROAD ALONG D287 OFFLOAD AND LOAD, TURN LEFT OR RIGHT INTO ESIDAKENI BURFORD TAXI RANK.

NB: LOAD AND OFFLOAD AT APPROVED AREAS ONLY.

12.2 2202DH2100BF00051107 - EZAKHENI E SECTION TO PIETERS INDUSTRIAL AREA.

INBOUND.

FROM SECTION E SUPERMARKET, CHIEF LUTHULI STREET TURN LEFT INTO MOSES MABIDA STREET ALONG MOSES MABIDA STREET, ALONG MOSES MADIBA, TURN RIGHT INTO RHOLIHLANHLA ROAD, ALONG RHOLIHLANHLA INTO PIETERS INDUSTRIAL AREA.

OR

FROM SECTION E SUPERMARKET, CHIEF ALBERT LUTHULI STREET, TURN RIGHT INTO MOSES MADIBA STREET, ALONG MOSES MADIBA STREET, TURN LEFT INTO P333 ROAD, ALONG P333 ROAD, INTO PIETERS INDUSTRIAL AREA



LGKZNG43-2023-JAN

**REGION: ALL** 

) Application Number: APP0148971

3) Applicant: MS DLADLA

ID NO. 8210085906086 Association: KLIPRIVER TAXI ASSOCIATION

5) Existing Licence Holder: NOT APPLICABLE

**ID NO.** NOT APPLICABLE

7) Type of application: NEW OPERATING LICENCE

9) Vehicle Type: MINIBUS

11) Region: UTHUKELA

2) Gazette Number: LGKZNG43-2023-JAN

4) Applicant Address: P.O BOX 713 LADYSMITH

6) Existing Licence Holder Address: NOT APPLICABLE

8) Operating Licence Number: NOTAVAILABLE

10) 1 X 15 (SEATED) + 0 (STANDING)

12.1 2202DH2202DH00052785 - ST.CHADS TO LADYSMITH/LYELL STREET TAXI RANK

INBOUND

FROM ST CHADS BUS TERMINUS, ALONG ST. CHADS ROAD TURN LEFT INTO HELPMEKAAR ROAD TO DANSKRAAL LOAD AND OFFLOAD ALONG HELPMEKAAR ROAD TURN LEFT INTO NEWCASTLE ROAD ALONG NEWCASTLE ROAD TURN LEFT INTO THOMPSON ROAD, ALONG THOMPSON ROAD INTO ILLING ROAD LOAD AND OFFLOAD, ALONG ILLING ROAD TURN RIGHT INTO ALFRED STREET ALONG ALFRED STREET TURN LEFT INTO CRAWSHAW ROAD INTO LYELL STREET ALONG LYELL STREET TURN LEFT INTO LYELL STREET TAXI RANK.

OUTBOUND:

FROM LYELL STREET TAXI RANK, TURN LEFT INTO QUEEN STREET ALONG QUEEN STREET TURN RIGHT INTO LYELL STREET, ALONG LYELL STREET INTO CRAWSHAW ROAD INTO NEWCASTLE ROAD, ALONG NEWCASTLE ROAD TURN RIGHT INTO HELPMEKAAR ROAD ALONG HELPMEKAAR ROAD TURN RIGHT INTO ST.CHADS ROAD OFFLOAD AND LOAD INTO ST.CHADS BUS TERMINUS.



LGKZNG43-2023-JAN

**REGION: ALL** 

Application Number: APP0148972

3) Applicant: MC ZULU

ID NO. 5601105750087 Association: KLIPRIVER TAXI ASSOCIATION

Existing Licence Holder: NOT APPLICABLE 5)

**ID NO.** NOT APPLICABLE

Type of application: NEW OPERATING LICENCE 7)

Vehicle Type: MINIBUS 9)

Region: UTHUKELA 11)

2) Gazette Number: LGKZNG43-2023-JAN

4) **Applicant Address:** O BOX 2289 LADYSMITH

Existing Licence Holder Address: NOT APPLICABLE 6)

Operating Licence Number: NOTAVAILABLE 8)

1 X 15 (SEATED) + 0 (STANDING) 10)

2202DJ2100BF00051124 - HOBSLAND TO LADYSMITH / LYELL STREET TAXI RANK. 12.1

INBOUND.

FROM APPROVED TAXI RANK D 343 ROAD, ALONG D343 ROAD, LOAD AND OFF LOAD PASSENGERS, ALONG D343 ROAD, EMHLANGANYELWA, TURN OFF, LOAD AND OFF LOAD D343 ROAD NGOJE, TURN OFF, LOAD AND OFF LOAD ALONG D343 ROAD KWA-MANZINI TURN OFF, LOAD AND OFF LOAD ALONG D343 ROAD INTO HYDEPARK ROAD, OFF LOAD ONLY, ALONG HYDE PARK INTO DIAMOND ROAD, ALONG DIAMOND ROADS, OFF LOAD ONLY, ALONG DIAMOND ROAD, TURN LEFT INTO EGERTON ROAD ALONG, TURN RIGHT INTO MURCHISON STREET, TURN LEFT INTO ALEXANDER STREET, ALONG ALEXANDRA STREET TURN RIGHT INTO LYELL STREET AND TURN LEFT INTO APPROVED TAXI RANK IN OK.

FROM LYELL STREET TAXI RANK OPPOSITE OK TURN RIGHT INTO LYELL STREET, ALONG LYELL STREET, INTO CRAWSHAW ROAD, TURN LEFT INTO ALBERT STREET, TURN RIGHT INTO MURCHISON STREET, TURN LEFT INTO EGERTON ROAD, TURN RIGHT INTO DIAMOND ROAD, INTO HYDE PARK ROAD, INTO D343 ROAD, KWA-MANZINI TURN OFF, LOAD AND OFFLOAD ALONG D343 ROAD, TURN OFF NGOJE, LOAD AND OFFLOAD D343, TURN OFF EMHLANGANYELWA SCHOOL, LOAD AND OFF LOAD D343 ROAD INTO APPROVED TAXI RANK AT HOBSLAND.

2)

4)

6)



## **GAZETTE**

LGKZNG43-2023-JAN

**REGION: ALL** 

Application Number: APP0148974

Applicant: MJ NGWENYA 3)

ID NO. 5208275501082 Association: KLIPRIVER TAXI ASSOCIATION

**Existing Licence Holder:** NOT APPLICABLE **ID NO.** NOT APPLICABLE 5)

Type of application: NEW OPERATING LICENCE 7)

Vehicle Type: MINIBUS 9) Region: UTHUKELA

**Operating Licence Number: NOTAVAILABLE** 8)

Gazette Number: LGKZNG43-2023-JAN

1 X 15 (SEATED) + 0 (STANDING) 10)

11) 12.1 2202F22100BF00051126 - KLEINFONTEIN TO LADYSMITH / LYELL STREET TAXI RANK

INBOUND
FROM EMBONDWENE KLEINFONTEIN TAXI RANK PROCEED TO EMADONGWENI OFFLOAD AND LOAD, PROCEED TO RIERSIDE OFFLOAD AND LOAD
AND PROCEED INTO INKUTHU ROAD AND TURN LEFT INTO DEBEERS PASS, TURN INTO BESTERS ROAD AND TURN LEFT INTO HARRISMITH ROAD
R103 AND PROCEED INTO PORT ROAD, TURN LEFT INTO KEATE STREET INTO ALEXANDRA STREET TURN RIGHT INTO LYELL STREET TAXI RANK.
ALTERNATIVLEY, FROM PORT ROAD INTO KING STREET, TURN LEFT INTO LYELL STREET AND TURN RIGHT INTO LYELLE STREET TAXI RANK.
OUTBOUND

OUTBOUND
FROM LYELL STREET TAXI RANK TURN LEFT INTO QUEEN STREET, TURN LEFT INTO KEATE STREET AND TURN RIGHT INTO PORT ROAD.
ALTERNATIVELY, FROM LYLLE STREET TAXI RANK TURN LEFT INTO QUEEN STREET AND LEFT INTO LYELL STREET, TURN RIGHT INTO KING STREET,
TURN ITO KING STREET THEN PORT ROAD AND INTO HARRISMITH ROAD R103. PROCEED WITH HARRISMITH ROAD R103 AND TURN INTO BESTER
ROAD, INTO DEBEERS PASS, PROCEED AND TURN RIGHT INTO INKUTHU ROAD THEN INTO RIVERSIDE TURN OFF, OFFLOAD AND LOAD AND
PROCEED TO EMADONGWENI, OFFLOAD AND LOAD AND PROCEED TO EMBONDWANE KLEINFONTEIN TAXI RANK.

**Existing Licence Holder Address:** NOT APPLICABLE

LADYSMITH

**Applicant Address:** 



LGKZNG43-2023-JAN

**REGION: ALL** 

1) **Application Number:** APP0148975

Applicant: BS PHAKATHI 3)

ID NO. 6807235355080 Association: KLIPRIVER TAXI ASSOCIATION

Existing Licence Holder: NOT APPLICABLE 5)

**ID NO. NOT APPLICABLE** 

Type of application: NEW OPERATING LICENCE 7)

Vehicle Type: MINIBUS 9)

Region: UTHUKELA 11)

2) Gazette Number: LGKZNG43-2023-JAN

4) **Applicant Address:** O BOX 2372 LADYSMITH 3370

Existing Licence Holder Address: NOT APPLICABLE 6)

8) Operating Licence Number: NOTAVAILABLE

1 X 15 (SEATED) + 0 (STANDING) 10)

12.1 2202DH2100BF00051106 - EZAKHENI TO LADYSMITH/EMNAMBITHI

FROM APPROVED TAXI RANK AT SECTION E SUPERMARKET, CHIEF LUTHULI STREET TURN RIGHT INTO MOSES MABIDA STREET, TURN LEFT INTO P333 ROAD, TURN RIGHT INTO PIETERS ROAD, TURN LEFT TO HELPMEKAAR ROAD, DANSKRAAL LOAD AND OFFLOAD, PROCEED TO HELPMEKAAR ROAD, TURN LEFT INTO NEWCASTLE ROAD AND TURN LEFT INTO THOMPSON ROAD, ILLING ROAD LOAD AND OFFLOAD, TURN RIGHT INTO ALFRED STREET, TURN LEFT INTO CRAWSHAW ROAD INTO LYELL STREET TURN LEFT INTO LYELL STREET, ALTERNATIVELY, PROCEED ALONG ALFRED STREET TURN LEFT INTO MURCHISON STREET OFFLOAD ALONG MURCHISON AND TURN LEFT INTO KING STEED AND LEFT INTO LYELL STREET AND THE PARK. TURN RIGHT INTO LYELL STREET TAXI RANK.

TURN LEFT INTO D287 ROAD ALONG D287 OFFLOAD AND LOAD, TURN LEFT INTO BEWCASTLE ROAD N11, TURN LEFT INTO DRIEFONTEIN ROAD, TURN LEFT INTO D287 ROAD ALONG D287 OFFLOAD AND LOAD, TURN LEFT OR RIGHT INTO ESIDAKENI BURFORD TAXI RANK.

NB: LOAD AND OFFLOAD AT APPROVED AREAS ONLY.

12.2 2202DH2100BF00051107 - EZAKHENI E SECTION TO PIETERS INDUSTRIAL AREA.

INBOUND.

FROM SECTION E SUPERMARKET, CHIEF LUTHULI STREET TURN LEFT INTO MOSES MABIDA STREET ALONG MOSES MABIDA STREET, ALONG MOSES MADIBA, TURN RIGHT INTO RHOLIHLANHLA ROAD, ALONG RHOLIHLANHLA INTO PIETERS INDUSTRIAL AREA.

OR

FROM SECTION E SUPERMARKET, CHIEF ALBERT LUTHULI STREET, TURN RIGHT INTO MOSES MADIBA STREET, ALONG MOSES MADIBA STREET, TURN LEFT INTO P333 ROAD, ALONG P333 ROAD, INTO PIETERS INDUSTRIAL AREA



LGKZNG43-2023-JAN

**REGION: ALL** 

1) Application Number: APP0148977

3) Applicant: BM KUBEKA ID NO. 7811115302088

ID NO. 7811115302088 Association: KLIPRIVER TAXI ASSOCIATION

5) Existing Licence Holder: NOT APPLICABLE

ID NO. NOT APPLICABLE

7) Type of application: NEW OPERATING LICENCE

9) Vehicle Type: MINIBUS

11) Region: UTHUKELA

2) Gazette Number: LGKZNG43-2023-JAN

4) Applicant Address: P.O BOX 1897 LADYSMITH

6) Existing Licence Holder Address: NOT APPLICABLE

NOT ALL PLICABLE

8) Operating Licence Number: NOTAVAILABLE

10) 1 X 15 (SEATED) + 0 (STANDING)

12.1 2202DH2100BF00051127 - ROSBOOM TO LADYSMITH / LYLEE STREET TAXI RANK.

INBOUND.

A. FROM ROSBOOM TAXI RANK D367 INTO SKIETDRIEFT ROAD OR PROCEED ALONG ROSBOOM ROAD AND TURN LEFT INTO R103 OFFLOAD AND LOAD OR ALONG SKIETDRIFT OFFLOAD AND LOAD, TURN INTO KLIPOORT, TURN INTO R103 AND TURN RIGHT INTO N11 AND TURN INTO LYLEE STREET TAXI RANK.

INBOUND

B. FROM INSIMBINI TAXI RANK IN ROSBOOM GOODHOPE D367 TURN LEFT INTO R103 OFFLOAD AND LOAD AND TURN RIGHT INTO N11 INTO LYELL STREET TAXI RANK.

OUTROUND

C. FROM LYELL STREET TAXI RANK TURN LEFT INTO QUEEN STREET AND TURN LEFT INTO LYELL STREET INTO N11 AND TURN LEFT INTO R103
ROAD AND TURN RIGHT INTO SKIETDRIFT ROAD AND TURN INTO KIPOORT, OFFLOAD AND LOAD ALONG KLIPOORT AND TURN INTO D367 ROAD AND
TURN RIGHT INTO ROSBOOM TAXI RANK. ALTERNATIVELY, FROM R103 ROAD TURN RIGHT INTO D367 OFFLOAD AND LOAD THEN PROCEED INTO
INSIMBINI TAXI RANK, GOOD HOPE.



LGKZNG43-2023-JAN

**REGION: ALL** 

1) Application Number: APP0148979

Applicant: SI SHABALALA 3)

ID NO. 8805255765087 Association: KLIPRIVER TAXI ASSOCIATION

Existing Licence Holder: NOT APPLICABLE 5)

**ID NO. NOT APPLICABLE** 

Type of application: NEW OPERATING LICENCE 7)

Vehicle Type: MINIBUS 9)

Region: UTHUKELA 11)

8) Operating Licence Number: NOTAVAILABLE

**Existing Licence Holder Address:** NOT APPLICABLE

Gazette Number: LGKZNG43-2023-JAN

1 X 15 (SEATED) + 0 (STANDING) 10)

**Applicant Address:** 

.O BOX 3711 LADYSMITH 3370

12.1 2202DH2100BF00051106 - EZAKHENI TO LADYSMITH/EMNAMBITHI

FROM APPROVED TAXI RANK AT SECTION E SUPERMARKET, CHIEF LUTHULI STREET TURN RIGHT INTO MOSES MABIDA STREET, TURN LEFT INTO P333 ROAD, TURN RIGHT INTO PIETERS ROAD, TURN LEFT TO HELPMEKAAR ROAD, DANSKRAAL LOAD AND OFFLOAD, PROCEED TO HELPMEKAAR ROAD, TURN LEFT INTO NEWCASTLE ROAD AND TURN LEFT INTO THOMPSON ROAD, ILLING ROAD LOAD AND OFFLOAD, TURN RIGHT INTO ALFRED STREET, TURN LEFT INTO CRAWSHAW ROAD INTO LYELL STREET TURN LEFT INTO LYELL STREET, ALTERNATIVELY, PROCEED ALONG ALFRED STREET TURN LEFT INTO MURCHISON STREET OFFLOAD ALONG MURCHISON AND TURN LEFT INTO KING STEED AND LEFT INTO LYELL STREET AND THE PARK. TURN RIGHT INTO LYELL STREET TAXI RANK.

2)

4)

6)

TURN LEFT INTO D287 ROAD ALONG D287 OFFLOAD AND LOAD, TURN LEFT INTO BEWCASTLE ROAD N11, TURN LEFT INTO DRIEFONTEIN ROAD, TURN LEFT INTO D287 ROAD ALONG D287 OFFLOAD AND LOAD, TURN LEFT OR RIGHT INTO ESIDAKENI BURFORD TAXI RANK.

NB: LOAD AND OFFLOAD AT APPROVED AREAS ONLY.

12.2 2202DH2100BF00051107 - EZAKHENI E SECTION TO PIETERS INDUSTRIAL AREA.

INBOUND.

FROM SECTION E SUPERMARKET, CHIEF LUTHULI STREET TURN LEFT INTO MOSES MABIDA STREET ALONG MOSES MABIDA STREET, ALONG MOSES MADIBA, TURN RIGHT INTO RHOLIHLANHLA ROAD, ALONG RHOLIHLANHLA INTO PIETERS INDUSTRIAL AREA.

OR

FROM SECTION E SUPERMARKET, CHIEF ALBERT LUTHULI STREET, TURN RIGHT INTO MOSES MADIBA STREET, ALONG MOSES MADIBA STREET, TURN LEFT INTO P333 ROAD, ALONG P333 ROAD, INTO PIETERS INDUSTRIAL AREA



LGKZNG43-2023-JAN

**REGION: ALL** 

1) Application Number: APP0148980

Applicant: P MAGASELA 3)

ID NO. 5910265608088

Association: KLIPRIVER TAXI ASSOCIATION

Existing Licence Holder: NOT APPLICABLE 5)

**ID NO. NOT APPLICABLE** 

Type of application: NEW OPERATING LICENCE 7)

Vehicle Type: MINIBUS 9)

Region: UTHUKELA 11)

2) Gazette Number: LGKZNG43-2023-JAN

4) **Applicant Address:** O BOX 1492 LADYSMITH

Existing Licence Holder Address: NOT APPLICABLE 6)

Operating Licence Number: NOTAVAILABLE 8)

1 X 15 (SEATED) + 0 (STANDING) 10)

12.1

2202DH2202DH00053442 - EZAKHENI TO LADYSMITH/LYELL STREET TAXI RANK ROUTE ONE A INBOUND: FROM EZAKHENI TAXI RANK AT SHAKA STREET,ALONG SHAKA STREET TURN INTO P325 LOAD AND OFFLOAD,ALONG P325 TURN LEFT INTO HELPMEKAAR ROAD LOAD AND OFFLOAD INTO DANSKRAAL LOAD AND OFFLOAD,ALONG HELPMEKAAR ROAD TURN LEFT INTO NEWCASTLE ROAD, TURN LEFT INTO THOMPSON ROAD INTO ILLING ROAD LOAD AND OFFLOAD ALONG ILLING ROAD TURN RIGHT INTO ALFRED STREET TURN LEFT INTO CRAWSHAW ROAD INTO LYEEL STREET, TURNRIGHT INTO LYELL STREET TAXI RANK. OR PROCEED ALONG ALFRED STREET, TURN LEFT INTO MURCHISON STREET OFFLOAD ALONG MURCHISON TURN LEFT INTO KING STREET TURN LEFT INTO LYELL STREET AND TURN RIGHT INTO LYELL STREET TAXI RANK.

B. OUTBOUND: FROM LYELL STREET TAXI RANK TURN LEFT INTO QUEEN STREET, TURN RIGHT INTO LYELL STREET ALONG LYEEL STREET INTO CRASHSHAW ROAD ALONG CRAWSHAW ROAD INTO NEWCASTLE ROAD ALONG NEWCASTLE ROAD TURN RIGHT INTO HELPMEKAAR ROAD ALONG HELPMEKAAR ROAD TURN RIGHT INTO P323 ROAD ALONG P325 ROAD TURN RIGHT INTO SHAKA STREET IN EZAKHENI TAXI RANK

A. INBOUND: FROM EZAKHENI D SECTION BUS TERMINUS STIMELA ROAD ALONG STIMELA ROAD TURN LEFT INTO P333 TURN LEFT INTO EZAKHENI INDUSTRIAL AREA(PIETERS).

B. OUTBOUND: USE THE SAME ROUTE AS PER FORWARD ROUTE.

CONTINUES ON PAGE 130 OF BOOK 2

Printed by and obtainable from the Government Printer, Bosman Street, Private Bag X85, Pretoria, 0001. Contact Centre Tel: 012-748 6200. eMail: info.egazette@gpw.gov.za Publications: Tel: (012) 748 6053, 748 6061, 748 6065



# KwaZulu-Natal Province KwaZulu-Natal Provinsie Isifundazwe saKwaZulu-Natali

## Provincial Gazette • Provinsiale Koerant • Igazethi Yesifundazwe

(Registered at the post office as a newspaper) • (As 'n nuusblad by die poskantoor geregistreer) (Irejistiwee njengephephandaba eposihhovisi)


Vol: 17

#### **PIETERMARITZBURG**

23 FEBRUARY 2023 23 FEBRUARIE 2023 No: 2513

# Part 2 of 4

# We all have the power to prevent AIDS



Prevention is the cure

AIDS HEWUNE

0800 012 322

DEPARTMENT OF HEALTH

N.B. The Government Printing Works will not be held responsible for the quality of "Hard Copies" or "Electronic Files" submitted for publication purposes







LGKZNG43-2023-JAN

**REGION: ALL** 

Gazette Number: LGKZNG43-2023-JAN

Operating Licence Number: NOTAVAILABLE

1) Application Number: APP0148994

Applicant: SM SITHEBE 3)

ID NO. 5605205361083 Association: KLIPRIVER TAXI ASSOCIATION

**Existing Licence Holder:** NOT APPLICABLE **ID NO.** NOT APPLICABLE 5)

Existing Licence Holder Address: NOT APPLICABLE 6)

2)

4)

8)

Type of application: NEW OPERATING LICENCE 7)

Vehicle Type: MINIBUS 9)

**Applicant Address:** 

.O BOX 767 LADYSMITH

Region: UTHUKELA 11)

1 X 15 (SEATED) + 0 (STANDING) 10)

2202DH2100BF00051129 - UMBULWANE TO LADYSMITH / LYELL STREET TAXI RANK 12.1

FROM TSAKANE TAXI RANK COMMUNITY HALL, TURN RIGHT INTO TSAKANE ROAD TURN RIGHT INTO MADIBA ROAD INTO CEMETRY ROAD, TURN LEFT INTO ILLING ROAD, OFFLOAD AND LOAD AND TURN INTO ALFRED STREET, TURN LEFT INTO CRAWSHAW ROAD AND TURN INTO LYLL STREET TAXI RANK.

ALTERNATIVELY, FROM ALFRED STREET TURN LEFT INTO MURCHISON STREET, TURN LEFT INTO KING STREET TURN INTO LYELL STREET TAXI RANK.

OUTBOUND FROM TSAKANE TAXI RANK COMMUNITY HALL, TURN LEFT INTO TSAKANE ROAD, TURN LEFT INTO PIETERS, TURN LEFT INTO WESTERN GATE INDUSTRIAL AREA IN PIETERS, TURN LEFT INTO BLUE STREET, TURN RIGHT INTO PIETERS TAXI RANK.

ALTERNATIVELY, FROM PIETERS ROAD TURN LEFT INTO P333 ROAD, TURN RIGHT INTO PIETERS INDISTRIAL AREAS IN PIETERS, TURN LEFT INTO BLUE STREET, TURN LEFT INTO PIERTERS TAXI RANK.



LGKZNG43-2023-JAN

**REGION: ALL** 

,	Province of Kwazulu-Natal				
1)	Application Number: APP0149003	2)	Gazette Number: LGKZNG43-2023-JAN		
3)	Applicant: AM CELE ID NO. 6202225787080 Association: IZINGOLWENI TAXI OWNERS ASSOCIATION	4)	Applicant Address: PO BOX 50 IZINGOLWENI 4260		
5)	Existing Licence Holder: NOT APPLICABLE ID NO. NOT APPLICABLE	6)	Existing Licence Holder Address: NOT APPLICABLE		
7)	Type of application: NEW OPERATING LICENCE	8)	Operating Licence Number: NOTAVAILABLE		
9)	Vehicle Type: MINIBUS	10)	1 X 15 (SEATED) + 0 (STANDING)		
11)	Region: UGU-OGWINI				
12.1	21008S21004R10050684 - IZINGOLWENI TO DURBAN	,			
	FROM APPROVED TAXI RANK IN IZINGOLWENI, TURN LEFT INTO N2-22, AND TURN LEFT INTO M4. PROCEED ALONG M4 TO DURBAN APPROVED TAXI RANK. OFFLOAD, LOAD AND RETURN ALONG THE FORWARD ROUTE IN REVERSE.				
12.2	21008S21008S00050687 - IZINGOLWENI TO EDEN STORE				
	FROM IZINGOLWENI TAXI RANK TAKE P284 TO EDEN STORE APPROVED TAXI RANK. OFFLOAD, LOAD AND RETURN ALONG THE FORWARD ROUT REVERSE.				
12.3	21008S21008S00050709 - IZINGOLWENI RURAL TO HARDING				
	FROM IZINGOLWENI TAXI RANK TURN LEFT TO N2-22.PROCEED ALONG N2-22 INTO HARDING TAXI RANK.OFFLOAD, LOAD AND RETURN ALONG THE FORWARD ROUTE IN REVERSE.				
12.4	21008S21008S00050719 - IZINGOLWENI TO MARGATE				
	FROM IZINGOLWENI TAXI RANK TAKE P284 AND TURN LEFT TO P732 AND STRAIGHT TO MARGATE TAXI RANK AND RETURN ALONG THE ROUTE.				
12.5	21008S21008S00050736 - IZINGOLWENI TO ORIBI FLATS				
	FROM IZINGOLWENI TAXI RANK TURN TO N2-22 ORIBI FLATS AND RE	TURN ALONG	THE SAME ROUTE.		
12.6	21008S21008S00050769 - IZINGOLWENI TO THONJENI / MAHLABATHINI.				
	FROM IZINGOLWENI TAXI RANK, TURN LEFT TO N2-22, TURN RIGHT TO D860 TO THONJENI / MAHLABATHINI AND RETURN ALONG THE SAME ROUTE.				
12.7	21008S21008S00050773 - IZINGOLWENI TO THUNGWA TAXI RANK.				
	FROM IZINGOLWENI TAXI RANK TURN LEFT TO N2-22, TURN RIGHT TO D1084 TO THUNGWA TAXI RANK. OFFLOAD, LOAD AND RETURN ALONG THE FORWARD ROUTE IN REVERSE.				
12.8	21008S2100HE10050765 - IZINGOLWENI TO PORT SHEPSTONE TAXI R	ANK.			
	FROM IZINGOLWENI TAXI RANK TAKE P284, THEN TURN LEFT TO N2-THE SAME ROUTE.	22 STRAIGHT 1	THROUGH TO PORT SHEPSTONE TAXI RANK AND RETURN ALONG		
12.9	22064C2206LS10050681 - IZINGOLWENI TO CHIBINI				
	FROM APPROVED TAXI RANK IN IZINGOLWENI TURN RIGHT INTO P28 RETURN ALONG THE FORWARD ROUTE IN REVERSE.	4,INTO N2,TUF	IN LEFT INTO P58, TO CHIBINI TAXI RANK. OFF LOAD, LOAD AND		
12.10	2209WC2209WC00050609 - IZINGOLWENI TO GCILIMA BAMBULA				

FROM APPROVED TAXI RANK IN IZINGOLWENI, INTO P284. PROCEED ALONG P284 INTO APPROVED TAXI RANK BAMBULA TAXI RANK, TURN LEFT TO P732 ROAD TO GCILIMA TAXI RANK, OFFLOAD, LOAD AND RETURN ALONG THE FORWARD ROUTE IN REVERSE.

12.10



2209WC2209WC00050609 - IZINGOLWENI TO GCILIMA BAMBULA

# **GAZETTE**

LGKZNG43-2023-JAN

**REGION: ALL** 

	Province of KwaZulu-Natal		1120101117122		
1)	Application Number: APP0149005	2)	Gazette Number: LGKZNG43-2023-JAN		
3)	Applicant: AM CELE ID NO. 6202225787080 Association: IZINGOLWENI TAXI OWNERS ASSOCIATION	4)	Applicant Address: PO BOX 50 IZINGOLWENI 4260		
5)	Existing Licence Holder: NOT APPLICABLE ID NO. NOT APPLICABLE	6)	Existing Licence Holder Address: NOT APPLICABLE		
7)	Type of application: NEW OPERATING LICENCE	8)	Operating Licence Number: NOTAVAILABLE		
9)	Vehicle Type: MINIBUS	10)	1 X 15 (SEATED) + 0 (STANDING)		
11)	Region: UGU-OGWINI				
12.1	21008S21004R10050684 - IZINGOLWENI TO DURBAN				
	FROM APPROVED TAXI RANK IN IZINGOLWENI, TURN LEFT INTO N2-22, AND TURN LEFT INTO M4. PROCEED ALONG M4 TO DURBAN APPROVEI RANK. OFFLOAD, LOAD AND RETURN ALONG THE FORWARD ROUTE IN REVERSE.				
12.2	21008S21008S00050687 - IZINGOLWENI TO EDEN STORE				
	ROM IZINGOLWENI TAXI RANK TAKE P284 TO EDEN STORE APPROVED TAXI RANK. OFFLOAD, LOAD AND RETURN ALONG THE FORWARD ROUTE IN EVERSE.				
12.3	21008S21008S00050709 - IZINGOLWENI RURAL TO HARDING				
	FROM IZINGOLWENI TAXI RANK TURN LEFT TO N2-22.PROCEED ALONG N2-22 INTO HARDING TAXI RANK.OFFLOAD, LOAD AND RETURN ALONG TH FORWARD ROUTE IN REVERSE.				
12.4	21008S21008S00050719 - IZINGOLWENI TO MARGATE				
	FROM IZINGOLWENI TAXI RANK TAKE P284 AND TURN LEFT TO P732 AI ROUTE.	ND STRAIGH	T TO MARGATE TAXI RANK AND RETURN ALONG THE SAME		
12.5	21008S21008S00050736 - IZINGOLWENI TO ORIBI FLATS				
	FROM IZINGOLWENI TAXI RANK TURN TO N2-22 ORIBI FLATS AND RETURN ALONG THE SAME ROUTE.				
12.6	21008S21008S00050769 - IZINGOLWENI TO THONJENI / MAHLABATHINI.				
	FROM IZINGOLWENI TAXI RANK, TURN LEFT TO N2-22, TURN RIGHT TO	D860 TO TH	ONJENI / MAHLABATHINI AND RETURN ALONG THE SAME ROUTE.		
12.7	21008S21008S00050773 - IZINGOLWENI TO THUNGWA TAXI RANK.				
	FROM IZINGOLWENI TAXI RANK TURN LEFT TO N2-22, TURN RIGHT TO D1084 TO THUNGWA TAXI RANK. OFFLOAD, LOAD AND RETURN ALONG THE FORWARD ROUTE IN REVERSE.				
12.8	21008S2100HE10050765 - IZINGOLWENI TO PORT SHEPSTONE TAXI RANK.				
	FROM IZINGOLWENI TAXI RANK TAKE P284, THEN TURN LEFT TO N2-22 STRAIGHT THROUGH TO PORT SHEPSTONE TAXI RANK AND RETURN ALONG THE SAME ROUTE.				
12.9	22064C2206LS10050681 - IZINGOLWENI TO CHIBINI				
	FROM APPROVED TAXI RANK IN IZINGOLWENI TURN RIGHT INTO P284, RETURN ALONG THE FORWARD ROUTE IN REVERSE.	,INTO N2,TUF	RN LEFT INTO P58, TO CHIBINI TAXI RANK. OFF LOAD, LOAD AND		

FROM APPROVED TAXI RANK IN IZINGOLWENI, INTO P284. PROCEED ALONG P284 INTO APPROVED TAXI RANK BAMBULA TAXI RANK, TURN LEFT TO P732 ROAD TO GCILIMA TAXI RANK, OFFLOAD, LOAD AND RETURN ALONG THE FORWARD ROUTE IN REVERSE.



LGKZNG43-2023-JAN

**REGION: ALL** 

Application Number: APP0149006

3) Applicant: ME MBOKAZI

ID NO. 7407205412083
Association: POMEROY TAXI ASSOCIATION

5)

**ID NO.** NOT APPLICABLE

Type of application: NEW OPERATING LICENCE 7)

Vehicle Type: MINIBUS 9) Region: UMZINYATHI 11)

Existing Licence Holder: NOT APPLICABLE

**Existing Licence Holder Address:** 6) NOT APPLICABLE

Gazette Number: LGKZNG43-2023-JAN

8) **Operating Licence Number: NOTAVAILABLE** 

1 X 15 (SEATED) + 0 (STANDING) 10)

Applicant Address:

**POMEROY** 

12.1

2001BC11008Z10053076 - APPROVED ROUTES POMEROY TAXI ASSOCIATION POMEROY TO JOHANNESBURG:
ALTERNATIVE 1 FROM: POMEROY TAXI RANK (SHEPSTONE STREET) TURN RIGHT INTO R33 POMEROY FOLLOW R33 TO HELPMEKAAR, FOLLOW R33
TO WILSON STREET, DUNDEE, FROM WILSON ST TURN LEFT INTO VICTORIA STREET (R68), FROM VICTORIA STREET TURN RIGHT INTO KARL
LANDMAN STREET (R68), FROM KARL LANDMAN STREET FOLLOW R68, FROM R68 TURN RIGHT INTO R621, FOLLOW R621 TO HATTINGSPRUIT, FROM
HATTINGSPRUIT FOLLOW R621 TO DANNHAUSER, FROM DANNHAUSER FOLLOW R621 TO N11 TURN RIGHT ONTO N11 FOLLOW N11 TO NEWCASTLE,
FROM NEWCASTLE TURN LEFT ONTO R34 (MEMEL), FOLLOW R34 TO MEMEL, FOLLOW R34 TO VREDE, FOLLOW R34 TO COMELIA (R103), FOLLOW
R103 TO VILLERS, FROM VILLERS TURN RIGHT ONTO N3, FOLLOW N3 TO HEIDELBURG, FOLLOW N3 TO JOHANNESBURG, FROM N3 TURN LEFT ONTO
M2, FROM M2 OFF- RAMP ONTO SIEMERT ROAD (M31), FROM SIMERT ROAD (M31) FOLLOW INTO END STREET, FROM END STREET OFF RAMP ONTO
ANDERSON STREET, FROM ANDERSON STREET TO NUGGET STREET, FROM NUGGET STREET TURN LEFT INTO COMMISSIONER STREET, FROM DEVILLERS
STREET TURN LEFT INTO WANDERERS, FROM WANDERERS TURN LEFT INTO NOORD STREET JOHANNESBURG RAILWAY STATION TAXI RANK.

2)

4)

RETURN, POMEROY TO JOHANNESBURG

RETURN. POMEROY TO JOHANNESBURG.
ALTERNATIVE 2 FROM POMEROY TAXI RANK (SHEPSTONE STREET) TURN RIGHT INTO R33 POMEROY, FOLLOW R33 TO HELPMEKAAR, FOLLOW R33
TO WILSON STREET, DUNDEE, FROM WILSON STREET TURN LEFT INTO VICTORIA STREET (R68), FROM VICTORIA STREET TURN RIGHT INTO KARL
LANDMAN STREET (R68), FROM KARL LANDMAN STREET FOLLOW R68, FROM R68 TURN RIGHT INTO R621 FOLLOW R621 TO HATTINGSPRUIT, FROM
HATTINGSPRUIT FOLLOW R621 TO DANNHAUSER, FROM DANNHAUSER FOLLOW R621 TO N11, TURN RIGHT N11, FOLLOW N117O NEWCASTLE
BYPASS, FROM NEWCASTLE BYPASS FOLLOW N11 TO VOLKSRUS (LAINGSNEK STREET), FROM LAINGSNEK STREET TURN LEFT INTO JOUBERT
STREET, FROM JOUBERT STREET TURN RIGHT INTO DAN PIENAAR STREET (R543), FROM DAN PIENAAR STREET TURN RIGHT ONTO R23 FOLLOW R23
TO STANDERTON (BOTHA STREET), FROM BOTHA STREET TURN LEFT INTO LOMBAARD STREET, FROM LOMBAARD STREET TURN LEFT INTO KROG
STREET, FROM KROG STREET EXIT STANDERTON ON R23 FOLLOW R23 PAS GREYLINGSTAD, FOLLOW R23 RS BALFOUR, FOLLOW R23 TO HEILDELBURG, AT HEILDELBURG TURN RIGHT ONTO N3 JOHANNESBURG, FOLLOW N3 TO JOHANNESBURG, FROM N3 TURN LEFT ONTO M2, FROM M2 OFF RAMP ONTO SIEMERT ROAD (M31), FROM SIEMERT ROAD (M31) FOLLOW INTO END STREET

12.2 2001BC2001BC00053078 - POMEROY TO TUGELA FERRY

FROM POMEROY TAXI (SHEPSTONE STREET) TURN LEFT ONTO R33 FOLLOW R33 TO TUGELA FERRY TAXI RANK OFF- LOAD & LOAD AND RETURN

12.3 2001BC2207BP10053084 - POMEROY TO DUNDEE

> FROM POMEROY TAXI RANK (SHEPSTONE STREET) TURN LEFT ONTO R33 FOLLOW R33 TO HELPMEKAAR, FOLLOW R33 TO WILSON STREET, DUNDEE, FROM WILSON STREET (R68) TURN RIGHT INTO VICTORIA STREET (R68), FROM VICTORIA STREET (R68) TURN LEFT INTO TAXI RANK OFF LOCAL AND LOAD AND RETURN.

KZNNRCBC601NS115122 - FROM POMEROY TAXI RANK (SHEPSTONE STREET) TURN LEFT INTO R33, TURN RIGHT P363(EMZWENI) PASS EMSITHA OFF LOAD AND LOAD, ENTANYEZULU OFF LOAD AND LOAD, STRAIGHT TO MACHIJANE ROAD OFF LOAD AND LOAD, MKHAMU OFF LOAD AND LOAD, TURN RIGHT TO KWALIDIMBI OFF LOAD AND LOAD AND RETURN USING THE SAME ROUTE. 12.4

KZNNRCBC601NS115153 - FROM POMEROY TAXI RANK TURN RIGHT INTO R33, FOLLOW R33 PASS BHOVINI TURN LEFT TO P32 OFF LOAD AND LOAD. 12.5 PASS MOZANE OFF LOAD AND LOAD, KWAMAYITHANQAZE OFF LOAD AND LOAD, FOLLOW HELPMEKAAR ROAD (P32) AND TURN LEFT P361 PASS DOUGLUS OFF LOAD AND LOAD, STRAIGHT TO ELENGE OFF LOAD AND LOAD AND RETURN BACK USING THE SAME ROUTE.

KZNNRCBC601NS115184 - POMEROY TO EMTHALENI FROM POMEROY TAXI RANK TURN LEFT INTO R33, FOLLOW R33 AND TURN LEFT D2287, PASS GORDIN OFF LOAD AND LOAD, GO STRAIGHT WITH D2287 TO STARS OFF LOAD AND LOAD, PASS EMTHALENI OFF LOAD AND LOAD AND RETURN USING THE SAME ROUTE. 12.6

KZNNRCBC601NS115215 - FROM POMEROY TAXI RANK TURN LEFT INTO R33, FOLLOW R33, TURN RIGHT INTO P281, FOLLOW P281 PASS ESTHUBINI PICK AND DROP, FOLLOW P281 PASS KWASHANGASE PICK AND DROP, FOLLOW P281 PASS GUNJANE OFF LOAD AND LOAD, FOLLOW P281 PASS KWAMNYOVU PICK AND DROP, PASS EZWENI, PASS KWANOGEJANE, KWAKHATHELA OFF LOAD AND LOAD UP TO EMANGWENI, ESDIBE PICK AND 12.7 DROP AND RETURN USING THE SAME ROUTE.

KZNNRCBC601NS115246 - POMEROY TO EMZENI 12.8

FROM POMEROY TAXI RANK (SHEPSTONE STREET) TURN LEFT INTO R33, FOLLOW R33 THEN TURN RIGHT INTO P281 PASS ESTHUBINI OFFLOAD AND LOAD, FOLLOW P281 TO KWASHANGASE PICK AND DROP, FOLLOW P281 PASS KWAMNYOVU OFFLOAD AND LOAD, PASS EMZWENI PICK AND DROP AND RETURN USING THE SAME ROUTE.

KZNNRCBC601NS115277 - FROM POMEROY TAXI RANK (SHEPSTONE STREET) TURN LEFT INTO R33 FOLLOW R33 TO ROAD FOUR PICK AND DROP, PASS GWAMANDA PICK AND DROP, PASS MAKHANKANE PICK AND DROP, PASS MQAWENI PICK AND DROP, PASS CHWAKA THEN TURN LEFT INTO D1273 FOLLOW D1273 PASS EMBONGOLWENI PICK AND DROP, PASS ESKHALENI PICK AND DROP PASS ESDAKENI PICK AND DROP, PASS KWATHISINI PICK AND DROP, PASS KWATHISINI UP TO KWANOCOMBOSHE PICK AND DROP AND RETURN BACK USING THE SAME ROUTE. 12.9

KZNNRCBC601NS115308 - FROM POMEROY TAXI RANK (SHEPSTONE STREET) TURN LEFT INTO R33 FOLLOW R33 UP TO ROAD FOUR PICK AND DROF 12.10 GWAMANDA PICK AND DROP, PASS MAKHANKANE PICK AND DROP, PASS MQAWENI PICK AND DROP, PASS CHWAKA THEN TURN LEFT INTO D1273 FOLLOW D1273 PASS EMBONGOLWENI PICK AND DROP, PASS ESKHALENI THAN TURN RIGHT TO KWAGXOBANYAWO PICK AND DROP AND RETURN USING THE SAME ROUTE

KZPRERC2802371 - POMEROY TO EMAHLABA
FROM POMEROY TAXI RANK (SHEPSTONE STREET) TURN LEFT INTO R33 FOLLOW R33 TO ROUD FOUR PICK AND DROP TURN LEFT INTO P365
GWAMANDA PICK AND DROP PASS MAKHANKANE THEN TURN LEFT P365 PASS NTILI PICK AND DROP PASS EHAWINI, EMNGENI, EMAZABELA,
EMAHLABA PICK AND DROP AND RETURN BACK USING THE SAME ROUTE.

KZPRERC2802420 - POMEROY TO OTHAME 12.12

FROM POMEROY TAXI RANK (SHEPSTONE STREE) TURN LEFT INTO R33 FOLLOW R33 TO ROAD FOUR PICK AND DROP, FOLLOW GWAMANDA PICK AND DROP, PASS MAKHANKANE PICK AND DROP, PASS MOAWENI PICK AND DROP, PASS CHWAKA THEN TURN LEFT INTO D1273 FOLLOW D1273 PASS EMBONGOLWENI PASS ESIKHALENI PICK AND DROP FOLLOW D1273 THEN TURN RIGHT KWADUMA PICK AND DROP PASS OSIZWENI PICK AND DROP PASS EMAWELE PICK AND DROP UP TO OTHAME PICK AND DROP AND RETURN BACK USING THE SAME ROUTE.



LGKZNG43-2023-JAN

**REGION: ALL** 

12.13 KZPRERC2802469 - POMEROY TO GREYTOWN
FROM GREYTOWN TAXI RANK (SHEPSTONE STREET) TURN LEFT INTO R33 FOLLOW R33 PASS TUGELA FERRY PASS KOPI, PASS KEATES DRIFT,
PASS NGOME AND DROP OFF, FOLLOW R33 THEN TURN RIGHT INTO R74, FOLLOW R74 AND TURN LEFT INTO BELL STREET AND TURN LEFT INTO
SARGEANT STREET UP TO GREYTOWN TAXI RANK DROP OFF AND PICK UP AND RETURN USING THE SAME ROUTE.

2)

4)

6)

8)

10)



GAZETTE

LGKZNG43-2023-JAN

**REGION: ALL** 

Gazette Number: LGKZNG43-2023-JAN

**Existing Licence Holder Address:** 

1 X 14 (SEATED) + 0 (STANDING)

Operating Licence Number: LGKZN0403000535

Applicant Address:

PIETERMARITZBURG KWA-ZULU NATAL

P O BOX 79795 WILLOWFONTAIN

NOT APPLICABLE

3201

Application Number: APP0149011 1)

Applicant: VC HLONGWANE 3) ID NO. 5605295608088

Association: WILLOWFONTEIN TAXI ASSOCIATION

Existing Licence Holder: NOT APPLICABLE 5)

ID NO. NOT APPLICABLE

Type of application: NEW OPERATING LICENCE 7)

Vehicle Type: MINIBUS 9)

Region: UMGUNGUNDLOVU 11)

22068T22068T00137067 - WILLOWFONTEIN TO SLATTER STREET - PMB 12.1

KWANDI OVU

FROM (ORIGIN): WILLOWFONTEIN TAXI TERMINUS-WILLOWFONTEIN/Z356 (KPE0061)

TO (DESTINATION): SLATTER STREET TAXI TERMINAL (KPC0023)
ROUTE: WILLOWFONTEIN,N48,UNNAMED ROAD,UNNAMED ROADN48, WILLOWFONTEIN, F.J.SITHOLE. SUTHERLAND MOSES MABHIDA (EDENDALE), LANGALIBALELE, RETIEF, PIETERMARITZ SLATTER.

OUTBOUND:
FROM (ORIGIN): SLATTER STREET TAXI TERMINAL (KPC0023)
TO (DESTINATION): WILLOWFONTEIN TAXI TERMINUS-WILLOWFONTEIN/Z356 (KPE0061)
ROUTE: PIETERITZ, PINE, MOSES MABHIDA (EDENDALE, SUTHERLANS, F.J.SITHOLE, WILLWOFONTEIN.

ALTERNATIVE ROUTING: OUTBOUND
A: PIETERMARITZ, WEST STREET BUS/TAXI STATION, WEST, JABU NDLOVU (LOOP)MOSES MABHIDA (EDENDALE), SUTHERLAND, F.J.SITHOLE, WILLOWFONTEIN

WILLOWFONTEIN
B:PIETERMARIZ, WEST STREET BUS/TAXI STATION, WEST BURGER, MOSES MABHIDA (EDENDALE SUTHERLAND, F.J.SITHOLE WILLOWFONTEIN
C: PIETERMARITZ, WEST STREET BUS/TAXI STATION, WEST PRINCE ALFRED, CAMPSDRIFT, MOSES MABHIDA (EDENDALE) SUTHERLAND,
F.J.SITHOLE, WILLOWFONTEIN
RESTRICTIONS:

ALONG WILLOWFONTEIN ROAD AND F.J. SITHOLE ROAD (FROM N10 TO SUNDERLAND ROAD), ONLY OFF-LOADING OF PASSENGERS IS PERMITTED. THE LOADING OF PASSENGERS ALONG THIS SECTION OF THE ROUTE IS NOT PERMITTED. SPECIAL CONDITIONS: DISPUTES AGAINST WILLOWFONTEIN TAXI ASSOCIATION:NONE.

12.2 22068T22068T00137068 - WILLOWFONTEIN TO SLATTER STREET - PME

PHUPHA

FROM (ORIGIN): WILLOWFONTEIN TAXI TERMINUS - WILLOWFONTEIN/ Z356 (KPE0061)
TO: (DESTINATION): SLATTER STREET TAXI TERMINAL (KPC0023) ROUTE: WILLOWFONTEIN, Z211 RETURN Z211, WILLOWFONTEIN, F.J.SITHOLE, SUTHERLAND, MOSES MABHIDA (EDENDALE), LANGALIBALELE (LONGMAKERT), RETIEF, PIETERMARITZ, SLATTER.

OUTBOUND:

FROM (ORIGIN): SLATTER STREET TAXI TERMINAL (KPC0023)
TO (DESTINATION): WILLOWFONTEIN TAXI RANK TERMINUS - WILLOWFONTEIN/Z356 (KPE0061) ROUTE: PIETERMARITZ, PINE, MOSES MABHIDA (EDENDALE), SUTHERLAND, F.J. SITHOLE, WILLOWFONTEIN.

ALTERNATIVE ROUTING:

A: PIETERMARITZ, WEST STREET BUS/TAXI STATION, WEST, JABU NDLOVU (LOOP), MOSES MABHIDA (EDENDALE), SUTHERLAND, F.J.SITHOLE,

WILLOWFONTEIN

WILLOW ON LIN.

B: PIETERMARITZ, WEST STREET BUS/TAXI STATION, WEST, BURGER, MOSES MABHIDA (EDENDALE), SUTHERLAND, F.J.SITHOLE, WILLOWFONTEIN.
C: PIETERMARITZ, WEST STREET BUS/TAXI STATION, WEST, PRINCE ALFRED, CAMPDRIFTT, MOSES MABHIDA (EDENDALE) SUTHERLAND

F.J.SITHOLE, WILLOWFONTEIN.

F.J.SITHOLE, WILLOWFONTEIN.
RESTRICTIONS:
ALONG WILLOWFONTEIN ROAD AND F.J.SITHOLE AND F.J.SITHOLE ROAD (FROM N10 TO SUTHERLAND ROAD), ONLY OFF-LOADING OF PASSENGERS
IS PERMITTED. THE LOADING OF PASSENGERS ALONG THIS SECTION OF THE ROUTE IS NOT PERMITTED.

12.3

TOMU

INDOUND.
FROM (ORIGIN): WILLOWFONTEIN TAXI TERMINUS - WILLOWFONTEIN/Z356 (KPE0061)
TO (DESTINATION): SLATTER STREET TAXI TERMINAL (KPC0023) ROUTE: Z356, Z371, Z381, V359, Z356, WILLOWFONTEIN, F.J.SITHOLE, SUTHERLAND, MOSES MABHIDA (EDENDALE), LANGALIBALELE (LONGMARKET), RETIEF, PIETERMARITZ, SLATTER

OUTBOUND:

OUTBOUND:
FROM (ORIGIN): SLATTER STREET TAXI TERMINAL (KPC0023)
TO (DESTINATION): WILLOWFONTEIN TAXI TERMINUS - WILLOWFONTEIN/Z356 (KPE0061) ROUTE: PIETERMARITZ, PINE, MOSESE MABHIDA (EDENDALE), SUNDERLAND, F.J.SITHOLE WILLOWFONTEIN
ALTERNATIVE ROUTING:
OUTBOUND
A: PIETERMARITZ, WEST, STREET BUS/ TAXI STATION, WEST, JABU NDLOVU (LOOP) MOSES MABHIDA (EDENDALE), SUTHERLAND, F.J.SITHOLE WILLOWFONTEIN

WILLOW-ON I EIN
B: PIETERAMRITZ, WEST STREET BUS/ TAXI STATION, WEST BURGER, MOSES MABHIDA (EDENDALE), SUTHERLAND, F. J. SITHOLE, WILLOWFONTEIN
C: PIETERMARITZ, WEST STREET BUS/ TAXI STATION, WEST, PRINCE ALFRED, CAMPDRIFT, MOSES MABHIDA (EDENDALE)SUTHERLAND,
F.J. SITHOLE, WILLOWFONTEIN
RESTRICTIONS: ALONG WILLOWFONTEIN ROAD AND F.J. SITHOLE ROAD (FROM N10 TO SUNTHERLAND ROAD) ONLY OFF-LOADING OF PASSENGERS
IS PERMITTED. THE LOADING OF PASSENGERS ALONG THIS SECTION OF THE ROUTE IS NOT PERMITTED.



LGKZNG43-2023-JAN

**REGION: ALL** 

12.4 22068T22068T00137066 - WILLOWFONTEIN TO SLATTER STREET - PMB

KHUZWAYO INBOUND: FROM WILLOWFONTEIN TAXI TERMINUS / Z356 (KPE0061) TO SLATTER STREET TAXI TERMINAL(KPC0023).

FROM WILLOWFONTEIN, Z248, Z290 RETURN Z290, Z248, WILLOWFONTEIN F.J. SITHOLE, SUTHERLAND, MOSES MABHIDA (EDENDALE) LANGALIBALELE (LONGMARKET) RETIEF, PIETERMARITZ, SLATTER.

FROM SLATTER STREET TAXI TERMINAL(KPC0023) TO WILLOWFONTEIN TAXI TERMINUS / Z356 (KPE0061).

FROM SLATTER STREET, PIETERMARITZ, PINE, MOSES MABHIDA (EDENDALE) SUTHERLAND, F.J. SITHOLE, WILLOWFONTEIN.

ALTERNATIVE ROUTING.

OUTBOUND.

A. PIETERMARITZ, WEST STREET BUS/TAXI STATION, WEST, JABU NDLOVU (LOOP) MOSES MABHIDA (EDENDALE), SUNDERLAND,F.J. SITHOLE, WILLOWFONTEIN

WILLOWFORTEIN
B. PIETERMARITZ, WEST STREET BUS/TAXI STATION, WEST, BURGER, MOSES MABHIDA (EDENDALE),S UTHERLAND, F.J. SITHOLE, WILLOWFONTEIN
C. PIETERMARITZ, WEST STREET BUS/TAXI STATION, WEST, PRINCE ALFRED, CAMPDRIFT, MOSES MABHIDA (EDENDALE) SUTHERLAND.
F.J.SITHOLE, WILLOWFONTEIN.

RESTRICTIONS: ALONG WILLOWFONTEIN ROAD AND F.J. SITHOLE ROAD (FROM 10HOO ON SUTHERLAND ROAD), ONLY OFF LOADING OF PASSENGERS IS PERMITTED. THE LOADING OF PASSENGERS ALONG THIS SECTION OF THE ROUTE IS NOT PERMITTED. SPECIAL CONDITIONS: DISPUTES AGAINST WILLOWFONTEIN TAXI ASSOCIATION.



LGKZNG43-2023-JAN

**REGION: ALL** 

1)	Application Number: APP0149013	2)	Gazette Number: LGKZNG43-2023-JAN	
3)	Applicant: FT MADONDO ID NO. 6909050468087 Association: TUGELA FERRY TAXI ASSOCIATION	4)	Applicant Address: PO BOX 229 TUGELA FERRY KWAZULU-NATAL	
5)	Existing Licence Holder: NOT APPLICABLE ID NO. NOT APPLICABLE	6)	3010 Existing Licence Holder Address: NOT APPLICABLE	
7)	Type of application: NEW OPERATING LICENCE	8)	Operating Licence Number: NOTAVAILABLE	
9)	Vehicle Type: MINIBUS	10)	1 X 15 (SEATED) + 0 (STANDING)	
11)	Region: UMZINYATHI			
12.1	196RCN8500T620 - FROM TUGELA FERRY TAXI RANK, TURN LEFT WITH R33 TO KWA-KOPI, THEN KWAKOPI TURN RIGHT WITH P128 PASS MBANGWENI, OPHATE, OPHATE, THEN TURN LEFT WITH P73 TO R74, THEN TURN RIGHT WITH R74 STRAIGHT TO RETIEF STREET, THEN TURN LEFT WITH RETIEF, TURN LEFT WITH BELL STREET, THEN RIGHT WITH VOORTREKKER STREET TO WEENEN TAXI RANK DROP OFF AND RETURN BACK WITH PASSENGERS USING THE SAME ROUTE.			
12.2	196RCN8500T636 - FROM TUGELA FERRY TAXI RANK TURN LEFT INTO STATION, CARRY ON WITH R33 TO WILSON STREET TILL SECOND ROE TURN LEFT TO DUNDEE TAXI RANK, DROP OFF AND PICK UP AND RET	BOTŚ, TURN L	LEFT INTO WILSON STREET, TURN WITH VICTORIA STREET, THEN	
12.3	196RCN8500T644 - FROM TUGELA FERRY TAXI RANK TURN LEFT INTO R33, FOLLOW R33, TURN RIGHT INTO P1272 PASS SIVIVANENI PICK AND DROP PASS MANDLENI, PICK UP AND DROP PASS KWAPARAFFINI STRAIGHT TO MANDLENI DROP OFF AND PICK UP AND RETURN USING THE SAME ROUT!			
12.4	196RCN8500T660 - FROM TUGELA FERRY TAXI RANK TURN RIGHT INTO R33 PASS HOSPITAL, PASS NGIDI PICK UP AND DROP OFF PASS CWAKA THEN TURN LEFT WITH P281, PASS GUNJANA PICK AND DROP AT MILWENI AREA OR MZWENI AND RETURN WITH THE PASSENGERS USING THE SAME ROUTE			
12.5	2202C722068T10052777 - TUGELA FERRY TO PIETERMARITZBURG FROM APPROVED TAXI RANK IN TUGELA FERRY INTO R33 PASS GREYTOWN, PASS NEW HANOVER INTO OLD GREYTOWN ROAD INTO PIETERMARITZBURG TAXI RANK, RETURN ALONG FORWARD ROUTE IN REVERSE.			
12.6	2202DH1205GJ10052783 - TUGELA FERRY TO JOHANNESBURG: FROM APPROVED RANK IN TUGELA FERRY PASS POMEROY, DUNDEE PASS NEW CASTLE PASS VOLKSRUST, STANDERTON PASS BALFOUR INTO HEIDELBURG INTO N3 PROCEED TO JOHANNESBURG TAXI RANK OFFLOAD, LOAD AND RETURN ALONG THE FORWARD ROUTE IN RESERVE.			
12.7	2202DH2202DH00052781 - TUGELA FERRY TO POMEROY FROM APPROVED TAXI RANK IN TUGELA FERRY INTO R33 AND PROCEED TO POMEROY TAXI RANK, RETURN ALONG THE SAME ROUTE.			
12.8	2202DH2206LS10052782 - TUGELA FERRY TO DURBAN FROM APPROVED TAXI RANK IN TUGELA FERRY INTO R33 PASS GREYTOWN PASS NEW HANOVER INTO OLD GREYTOWN ROAD INTO N3 DROP OFF PASSENGERS ONLY AT PINETOWN M13, BACK INTO N3 INTO ALICE STREET DROP AND LOAD PASSENGERS, RETURN ALONG THE FORWARD ROUTE IN RESERVE.			

2)

4)

6)



## **GAZETTE**

LGKZNG43-2023-JAN

**REGION: ALL** 

) Application Number: APP0149014

3) Applicant: TA MSIMANGO ID NO. 6910015522083

ID NO. 6910015522083 Association: KLIPRIVER TAXI ASSOCIATION

5) Existing Licence Holder: NOT APPLICABLE

**ID NO.** NOT APPLICABLE

Type of application: NEW OPERATING LICENCE 8) Operating Licence

7) Type of application: NE9) Vehicle Type: MINIBUS

11) Region: UTHUKELA

8) Operating Licence Number: NOTAVAILABLE

Existing Licence Holder Address: NOT APPLICABLE

Gazette Number: LGKZNG43-2023-JAN

10) 1 X 15 (SEATED) + 0 (STANDING)

**Applicant Address:** 

O BOX 3907

LADYSMITH

12.1 2202DH2100BF00051127 - ROSBOOM TO LADYSMITH / LYLEE STREET TAXI RANK.

INBOUND.

A. FROM ROSBOOM TAXI RANK D367 INTO SKIETDRIEFT ROAD OR PROCEED ALONG ROSBOOM ROAD AND TURN LEFT INTO R103 OFFLOAD AND LOAD OR ALONG SKIETDRIFT OFFLOAD AND LOAD, TURN INTO KLIPOORT, TURN INTO R103 AND TURN RIGHT INTO N11 AND TURN INTO LYLEE STREET TAXI RANK.

INBOUND

B. FROM INSIMBINI TAXI RANK IN ROSBOOM GOODHOPE D367 TURN LEFT INTO R103 OFFLOAD AND LOAD AND TURN RIGHT INTO N11 INTO LYELL STREET TAXI RANK.

OUTROUND

C. FROM LYELL STREET TAXI RANK TURN LEFT INTO QUEEN STREET AND TURN LEFT INTO LYELL STREET INTO N11 AND TURN LEFT INTO R103
ROAD AND TURN RIGHT INTO SKIETDRIFT ROAD AND TURN INTO KIPOORT, OFFLOAD AND LOAD ALONG KLIPOORT AND TURN INTO D367 ROAD AND
TURN RIGHT INTO ROSBOOM TAXI RANK. ALTERNATIVELY, FROM R103 ROAD TURN RIGHT INTO D367 OFFLOAD AND LOAD THEN PROCEED INTO
INSIMBINI TAXI RANK, GOOD HOPE.



LGKZNG43-2023-JAN

**REGION: ALL** 

Application Number: APP0149016

3) Applicant: M NXUMALO ID NO. 8805046176081

Association: POMEROY TAXI ASSOCIATION

Existing Licence Holder: NOT APPLICABLE 5)

**ID NO.** NOT APPLICABLE

Type of application: NEW OPERATING LICENCE 7)

Vehicle Type: MINIBUS 9) Region: UMZINYATHI 11)

Gazette Number: LGKZNG43-2023-JAN 2)

4) Applicant Address: **POMEROY** 

**Existing Licence Holder Address:** 6)

NOT APPLICABLE

8) **Operating Licence Number: NOTAVAILABLE** 

1 X 15 (SEATED) + 0 (STANDING) 10)

2001BC11008Z10053076 - APPROVED ROUTES POMEROY TAXI ASSOCIATION POMEROY TO JOHANNESBURG:
ALTERNATIVE 1 FROM: POMEROY TAXI RANK (SHEPSTONE STREET) TURN RIGHT INTO R33 POMEROY FOLLOW R33 TO HELPMEKAAR, FOLLOW R33
TO WILSON STREET, DUNDEE, FROM WILSON ST TURN LEFT INTO VICTORIA STREET (R68), FROM VICTORIA STREET TURN RIGHT INTO KARL
LANDMAN STREET (R68), FROM KARL LANDMAN STREET FOLLOW R68, FROM R68 TURN RIGHT INTO R621, FOLLOW R621 TO HATTINGSPRUIT, FROM
HATTINGSPRUIT FOLLOW R621 TO DANNHAUSER, FROM DANNHAUSER FOLLOW R621 TO N11 TURN RIGHT ONTO N11 FOLLOW N11 TO NEWCASTLE,
FROM NEWCASTLE TURN LEFT ONTO R34 (MEMEL), FOLLOW R34 TO MEMEL, FOLLOW R34 TO VREDE, FOLLOW R34 TO COMELIA (R103), FOLLOW
R103 TO VILLERS, FROM VILLERS TURN RIGHT ONTO N3, FOLLOW N3 TO HEIDELBURG, FOLLOW N3 TO JOHANNESBURG, FROM N3 TURN LEFT ONTO
M2, FROM M2 OFF- RAMP ONTO SIEMERT ROAD (M31), FROM SIMERT ROAD (M31) FOLLOW INTO END STREET, FROM END STREET OFF RAMP ONTO
ANDERSON STREET, FROM ANDERSON STREET TO NUGGET STREET, FROM NUGGET STREET TURN LEFT INTO COMMISSIONER STREET, FROM DEVILLERS
STREET TURN LEFT INTO WANDERERS, FROM WANDERERS TURN LEFT INTO NOORD STREET JOHANNESBURG RAILWAY STATION TAXI RANK. 12.1

RETURN, POMEROY TO JOHANNESBURG

RETURN. POMEROY TO JOHANNESBURG.
ALTERNATIVE 2 FROM POMEROY TAXI RANK (SHEPSTONE STREET) TURN RIGHT INTO R33 POMEROY, FOLLOW R33 TO HELPMEKAAR, FOLLOW R33
TO WILSON STREET, DUNDEE, FROM WILSON STREET TURN LEFT INTO VICTORIA STREET (R68), FROM VICTORIA STREET TURN RIGHT INTO KARL
LANDMAN STREET (R68), FROM KARL LANDMAN STREET FOLLOW R68, FROM R68 TURN RIGHT INTO R621 FOLLOW R621 TO HATTINGSPRUIT, FROM
HATTINGSPRUIT FOLLOW R621 TO DANNHAUSER, FROM DANNHAUSER FOLLOW R621 TO N11, TURN RIGHT N11, FOLLOW N117O NEWCASTLE
BYPASS, FROM NEWCASTLE BYPASS FOLLOW N11 TO VOLKSRUS (LAINGSNEK STREET), FROM LAINGSNEK STREET TURN LEFT INTO JOUBERT
STREET, FROM JOUBERT STREET TURN RIGHT INTO DAN PIENAAR STREET (R543), FROM DAN PIENAAR STREET TURN RIGHT ONTO R23 FOLLOW R23
TO STANDERTON (BOTHA STREET), FROM BOTHA STREET TURN LEFT INTO LOMBAARD STREET, FROM LOMBAARD STREET TURN LEFT INTO KROG
STREET, FROM KROG STREET EXIT STANDERTON ON R23 FOLLOW R23 PAS GREYLINGSTAD, FOLLOW R23 RS BALFOUR, FOLLOW R23 TO HEILDELBURG, AT HEILDELBURG TURN RIGHT ONTO N3 JOHANNESBURG, FOLLOW N3 TO JOHANNESBURG, FROM N3 TURN LEFT ONTO M2, FROM M2 OFF RAMP ONTO SIEMERT ROAD (M31), FROM SIEMERT ROAD (M31) FOLLOW INTO END STREET

12.2 2001BC2001BC00053078 - POMEROY TO TUGELA FERRY

FROM POMEROY TAXI (SHEPSTONE STREET) TURN LEFT ONTO R33 FOLLOW R33 TO TUGELA FERRY TAXI RANK OFF- LOAD & LOAD AND RETURN

12.3 2001BC2207BP10053084 - POMEROY TO DUNDEE

> FROM POMEROY TAXI RANK (SHEPSTONE STREET) TURN LEFT ONTO R33 FOLLOW R33 TO HELPMEKAAR, FOLLOW R33 TO WILSON STREET, DUNDEE, FROM WILSON STREET (R68) TURN RIGHT INTO VICTORIA STREET (R68), FROM VICTORIA STREET (R68) TURN LEFT INTO TAXI RANK OFF LOCAL AND LOAD AND RETURN.

KZNNRCBC601NS115122 - FROM POMEROY TAXI RANK (SHEPSTONE STREET) TURN LEFT INTO R33, TURN RIGHT P363(EMZWENI) PASS EMSITHA OFF LOAD AND LOAD, ENTANYEZULU OFF LOAD AND LOAD, STRAIGHT TO MACHIJANE ROAD OFF LOAD AND LOAD, MKHAMU OFF LOAD AND LOAD, TURN RIGHT TO KWALIDIMBI OFF LOAD AND LOAD AND RETURN USING THE SAME ROUTE. 12.4

KZNNRCBC601NS115153 - FROM POMEROY TAXI RANK TURN RIGHT INTO R33, FOLLOW R33 PASS BHOVINI TURN LEFT TO P32 OFF LOAD AND LOAD. 12.5 PASS MOZANE OFF LOAD AND LOAD, KWAMAYITHANQAZE OFF LOAD AND LOAD, FOLLOW HELPMEKAAR ROAD (P32) AND TURN LEFT P361 PASS DOUGLUS OFF LOAD AND LOAD, STRAIGHT TO ELENGE OFF LOAD AND LOAD AND RETURN BACK USING THE SAME ROUTE.

KZNNRCBC601NS115184 - POMEROY TO EMTHALENI FROM POMEROY TAXI RANK TURN LEFT INTO R33, FOLLOW R33 AND TURN LEFT D2287, PASS GORDIN OFF LOAD AND LOAD, GO STRAIGHT WITH D2287 TO STARS OFF LOAD AND LOAD, PASS EMTHALENI OFF LOAD AND LOAD AND RETURN USING THE SAME ROUTE. 12.6

KZNNRCBC601NS115215 - FROM POMEROY TAXI RANK TURN LEFT INTO R33, FOLLOW R33, TURN RIGHT INTO P281, FOLLOW P281 PASS ESTHUBINI PICK AND DROP, FOLLOW P281 PASS KWASHANGASE PICK AND DROP, FOLLOW P281 PASS GUNJANE OFF LOAD AND LOAD, FOLLOW P281 PASS KWAMNYOVU PICK AND DROP, PASS EZWENI, PASS KWANOGEJANE, KWAKHATHELA OFF LOAD AND LOAD UP TO EMANGWENI, ESDIBE PICK AND 12.7 DROP AND RETURN USING THE SAME ROUTE.

KZNNRCBC601NS115246 - POMEROY TO EMZENI 12.8

FROM POMEROY TAXI RANK (SHEPSTONE STREET) TURN LEFT INTO R33, FOLLOW R33 THEN TURN RIGHT INTO P281 PASS ESTHUBINI OFFLOAD AND LOAD, FOLLOW P281 TO KWASHANGASE PICK AND DROP, FOLLOW P281 PASS KWAMNYOVU OFFLOAD AND LOAD, PASS EMZWENI PICK AND DROP AND RETURN USING THE SAME ROUTE.

KZNNRCBC601NS115277 - FROM POMEROY TAXI RANK (SHEPSTONE STREET) TURN LEFT INTO R33 FOLLOW R33 TO ROAD FOUR PICK AND DROP, PASS GWAMANDA PICK AND DROP, PASS MAKHANKANE PICK AND DROP, PASS MQAWENI PICK AND DROP, PASS CHWAKA THEN TURN LEFT INTO D1273 FOLLOW D1273 PASS EMBONGOLWENI PICK AND DROP, PASS ESKHALENI PICK AND DROP PASS ESDAKENI PICK AND DROP, PASS KWATHISINI PICK AND DROP, PASS KWATHISINI UP TO KWANOCOMBOSHE PICK AND DROP AND RETURN BACK USING THE SAME ROUTE. 12.9

KZNNRCBC601NS115308 - FROM POMEROY TAXI RANK (SHEPSTONE STREET) TURN LEFT INTO R33 FOLLOW R33 UP TO ROAD FOUR PICK AND DROF 12.10 GWAMANDA PICK AND DROP, PASS MAKHANKANE PICK AND DROP, PASS MQAWENI PICK AND DROP, PASS CHWAKA THEN TURN LEFT INTO D1273 FOLLOW D1273 PASS EMBONGOLWENI PICK AND DROP, PASS ESKHALENI THAN TURN RIGHT TO KWAGXOBANYAWO PICK AND DROP AND RETURN USING THE SAME ROUTE

KZPRERC2802371 - POMEROY TO EMAHLABA
FROM POMEROY TAXI RANK (SHEPSTONE STREET) TURN LEFT INTO R33 FOLLOW R33 TO ROUD FOUR PICK AND DROP TURN LEFT INTO P365
GWAMANDA PICK AND DROP PASS MAKHANKANE THEN TURN LEFT P365 PASS NTILI PICK AND DROP PASS EHAWINI, EMNGENI, EMAZABELA,
EMAHLABA PICK AND DROP AND RETURN BACK USING THE SAME ROUTE.

KZPRERC2802420 - POMEROY TO OTHAME 12.12

FROM POMEROY TAXI RANK (SHEPSTONE STREE) TURN LEFT INTO R33 FOLLOW R33 TO ROAD FOUR PICK AND DROP, FOLLOW GWAMANDA PICK AND DROP, PASS MAKHANKANE PICK AND DROP, PASS MOAWENI PICK AND DROP, PASS CHWAKA THEN TURN LEFT INTO D1273 FOLLOW D1273 PASS EMBONGOLWENI PASS ESIKHALENI PICK AND DROP FOLLOW D1273 THEN TURN RIGHT KWADUMA PICK AND DROP PASS OSIZWENI PICK AND DROP PASS EMAWELE PICK AND DROP UP TO OTHAME PICK AND DROP AND RETURN BACK USING THE SAME ROUTE.



LGKZNG43-2023-JAN

**REGION: ALL** 

12.13 KZPRERC2802469 - POMEROY TO GREYTOWN
FROM GREYTOWN TAXI RANK (SHEPSTONE STREET) TURN LEFT INTO R33 FOLLOW R33 PASS TUGELA FERRY PASS KOPI, PASS KEATES DRIFT,
PASS NGOME AND DROP OFF, FOLLOW R33 THEN TURN RIGHT INTO R74, FOLLOW R74 AND TURN LEFT INTO BELL STREET AND TURN LEFT INTO
SARGEANT STREET UP TO GREYTOWN TAXI RANK DROP OFF AND PICK UP AND RETURN USING THE SAME ROUTE.



LGKZNG43-2023-JAN

**REGION: ALL** 

1)	Application Number: APP0149017	2)	Gazette Number: LGKZNG43-2023-JAN
3)	Applicant: T MNTUNGWA ID NO. 8301140691084 Association: TUGELA FERRY TAXI ASSOCIATION	4)	Applicant Address: P.O BOX 1057 TUGELA FERRY 3010
5)	Existing Licence Holder: NOT APPLICABLE ID NO. NOT APPLICABLE	6)	Existing Licence Holder Address: NOT APPLICABLE
7)	Type of application: NEW OPERATING LICENCE	8)	Operating Licence Number: NOTAVAILABLE
9)	Vehicle Type: MINIBUS	10)	1 X 15 (SEATED) + 0 (STANDING)
11)	Region: UMZINYATHI		
12.1	196RCN8500T620 - FROM TUGELA FERRY TAXI RANK, TURN LEFT WITH R33 TO KWA-KOPI, THEN KWAKOPI TURN RIGHT WITH P128 PASS MBANGWENI, OPHATE, OPHATE, THEN TURN LEFT WITH P73 TO R74, THEN TURN RIGHT WITH R74 STRAIGHT TO RETIEF STREET, THEN TURN LEFT WITH BELL STREET, TURN RIGHT WITH VOORTREKKER STREET TO WEENEN TAXI RANK DROP OFF AND RETURN BACK WITH PASSENGERS USING THE SAME ROUTE.		
12.2	196RCN8500T636 - FROM TUGELA FERRY TAXI RANK TURN LEFT INTO R33, FOLLOW R33 PASS CWAKA, PASS POMEROY, PASS HELPMEKAAR POLICE STATION, CARRY ON WITH R33 TO WILSON STREET TILL SECOND ROBOTS, TURN LEFT INTO WILSON STREET, TURN WITH VICTORIA STREET, THEN TURN LEFT TO DUNDEE TAXI RANK, DROP OFF AND PICK UP AND RETURN BACK WITH PASSENGERS USING THE SAME ROUTE.		
12.3	196RCN8500T644 - FROM TUGELA FERRY TAXI RANK TURN LEFT INTO R3 PASS MANDLENI, PICK UP AND DROP PASS KWAPARAFFINI STRAIGHT TO		
12.4	196RCN8500T660 - FROM TUGELA FERRY TAXI RANK TURN RIGHT INTO R33 PASS HOSPITAL, PASS NGIDI PICK UP AND DROP OFF PASS CWAKA THEN TURN LEFT WITH P281, PASS GUNJANA PICK AND DROP AT MILWENI AREA OR MZWENI AND RETURN WITH THE PASSENGERS USING THE SAME ROUTE		
12.5	2202C722068T10052777 - TUGELA FERRY TO PIETERMARITZBURG FROM APPROVED TAXI RANK IN TUGELA FERRY INTO R33 PASS GREYTOWN, PASS NEW HANOVER INTO OLD GREYTOWN ROAD INTO PIETERMARITZBURG TAXI RANK, RETURN ALONG FORWARD ROUTE IN REVERSE.		
12.6	2202DH1205GJ10052783 - TUGELA FERRY TO JOHANNESBURG: FROM APPROVED RANK IN TUGELA FERRY PASS POMEROY, DUNDEE PASS NEW CASTLE PASS VOLKSRUST, STANDERTON PASS BALFOUR INTO HEIDELBURG INTO N3 PROCEED TO JOHANNESBURG TAXI RANK OFFLOAD, LOAD AND RETURN ALONG THE FORWARD ROUTE IN RESERVE.		
12.7	2202DH2202C710052780 - TUGELA FERRY TO GREYTOWN FROM APPROVED TAXI RANK IN TUGELA FERRY INTO R33 ROADS, PASS KEATES DRIFT - INTO GREYTOWN TAXI RANK RETURN ALONG THE SAME ROUTE.		
12.8	2202DH2202DH00052781 - TUGELA FERRY TO POMEROY FROM APPROVED TAXI RANK IN TUGELA FERRY INTO R33 AND PROCEED	D ТО РОМЕ	EROY TAXI RANK, RETURN ALONG THE SAME ROUTE.
12.9	2202DH2206LS10052782 - TUGELA FERRY TO DURBAN FROM APPROVED TAXI RANK IN TUGELA FERRY INTO R33 PASS GREYTOWN PASS NEW HANOVER INTO OLD GREYTOWN ROAD INTO N3 DROP OFF PASSENGERS ONLY AT PINETOWN M13, BACK INTO N3 INTO ALICE STREET DROP AND LOAD PASSENGERS, RETURN ALONG THE FORWARD ROUTE IN RESERVE.		



LGKZNG43-2023-JAN

**REGION: ALL** 

1)	Application	Number:	APP0149018
----	-------------	---------	------------

3) Applicant: ZT DUBE

ID NO. 6602235416085
Association: KWAMBONAMBI LOCAL & LONG D. TAXI ASS.

Existing Licence Holder: NOT APPLICABLE 5)

**ID NO. NOT APPLICABLE** 

2) Gazette Number: LGKZNG43-2023-JAN

4) **Applicant Address:** O BOX 97 KWA-MBONAMBI

**Existing Licence Holder Address:** NOT APPLICABLE 6)

Type of application: NEW OPERATING LICENCE 7)

Vehicle Type: MINIBUS 9) Region: KING CETSHWAYO 11)

Operating Licence Number: NOTAVAILABLE 8)

1 X 13 (SEATED) + 0 (STANDING) 10)

12.1 2207UV22074410055893 - KWAMBONAMBI TO MTUBATUBA

> FROM KWAMBONAMBI TAXI RANK IN REGIA STREET AT KWAMBONAMBI, GO DOWN THE ROAD (REGIA STREET), TURN RIGHT INTO P232, GO DOWN THE ROAD, TURN LEFT INTO N2 FREEWAY, PASS PENICUICK, TEZA, SAFARI, KWAMSANI.

FROM KWAMBONAMBI TAXI RANK IN REGIA STREET AT KWAMBONAMBI, GO DOWN THE ROAD (REGIA STREET), TURN RIGHT INTO P232, GO DOWN THE ROAD, TURN LEFT ONTO N2 FREEWAY, PASS PENICUICK, TEZA, SAFARI, KWAMSANI, TURN RIGHT INTO R618, RIGHT INTO THE PLATZA RANK, OFFLOAD AND RETURN WITHOUT PASSENGERS.

12.2 2207UV2207UV00055891 - SOKHULU TO KWAMBONAMBI

FROM SOKHULU TAXI RANK, GO DOWN MAPHELANE ROAD, PASS CASOLINE SAW MILL, PASS MALANGA PAN, PASS QEDUSIZI BOTTLE STORE, GO ACROSS N2 FREEWAY, GO UP P232 ROAD, TURN LEFT TO REGIA STREET, GO DOWN THE ROAD TO KWAMBONAMBI TAXI RANK.

12.3 2207UV2207W310055890 - KWAMBONAMBI TO RICHARDS BAY

> FROM KWAMBONAMBI TAXI RANK IN REGIA STREET AT KWAMBONAMBI, GO DOWN THE ROAD (REGIA STREET), TURN RIGHT TO P232, GO DOWN TURN LEFT TO N2 FREEWAY, GO DOWN PASS MPOSA, PASS ENSELENI, TURN LEFT TO D249, GO UP THE ROAD TURNING LEFT TO KRUGERRAND ROAD, GO DOWN TO CBD TAXI RANK AT RICHARDS BAY, OFFLOAD AND RETURN WITH PASSENGERS

2207UV2209Q910055894 - KWAMBONAMBI TO NHLABANE RESERVE 12.4

FROM KWAMBONAMBI TAXI RANK IN REGIA STREET, GO DOWN THE ROAD (REGIA STREET), TURN RIGHT INTO P232, GO DOWN, TURN LEFT ONTO N2 FREEWAY, TURN RIGHT INTO TANER ROAD, GO DOWN TO B-RANK, OFFLOAD AND RETURN WITHOUT PASSENGERS.



LGKZNG43-2023-JAN

**REGION: ALL** 

Application Number: APP0149019 1)

3) Applicant: NP MIYA ID NO. 9012170478081

Association: MOPHELA ESTON TAXI OWNERS ASSOCIATION

Existing Licence Holder: ME MIYA 5)

ID NO. 4709045336080

Gazette Number: LGKZNG43-2023-JAN 2)

4) Applicant Address:

30407 MR 430 SANKONTSHE AREA HAMMARSDALE

Existing Licence Holder Address: P.O BOX 30407 6)

**HAMMASDALE** KWAZULU-NATAL

Type of application: RENEWAL AND DECEASED TRANSFER

Vehicle Type: MINIBUS 9)

Region: DURBAN WEST 11)

7)

Operating Licence Number: LGKZN1503001584 8)

1 X 15 (SEATED) + 0 (STANDING) 10)

12.1 22068T2100H300050934 - MOPHELA TO RICHMOND

FROM APPROVED TAXI RANK AT ESTON (P21), INTO P24, TURN LEFT TO R624 TO RICHMOND, TURN RIGHT TO R56 RICHMOND AND IXOPO MAIN ROAD, TURN LEFT TO SHEPSTONE STREET TO TOWN, TURN RIGHT TO CHILLY STREET, RIGHT INTO NELSON STREET TO APPROVED TAXI RANK IN RICHMOND (CORNER OF CHILLY STREET AND NELSON STREET), DIRECT AND RETURN.

FROM APPROVED TAXI RANK IN RICHMOND (CORNER CHILLY STREET AND NELSON STREET), INTO NELSON STREET, INTO CHILLY STREET, LEFT INTO SHEPSTONE STREET, RIGHT INTO R56 RICHMOND AND IXOPO MAIN ROAD, INTO P24, PROCEED TO APPROVED TAXI RANK IN ESTON (P21), DIRECT AND RETURN.

12.2 22068T2100H300050936 - MOPHELA TO PIETERMARITZBURG

FROM MOPHELA TO APPROVED TAXI RANK IN BERG STREET RANK NO. 2 – BELOW RETIEF STREET.

FROM APPROVED TAXI BANK IN MOPHELA WHICH IS SITUATED AT THE CORNER OF MEYIWA BOAD AND SANKOTSHE AND MOPHELA BOAD. INTO PHOW APPROVED TAX HAIRN IN MOPHELA WHICH IS STIDITED AT THE CORNER OF METIWA HOAD AND SANKOTSHE AND MOPHELA HOAD, INTO P430, INTO P385, WHICH BECOMES UITKOMST STREET, CROSS OVER TO VAN DE PLANK SQUARE (PICK UP PASSENGERS ONLY, NO OFF LOADING PASSENGERS), BACK ONTO R103 TOWARDS UMLAAS ROAD, TURN RIGHT INTO R603, TOWARDS UMLAAS ROAD AND JOIN N3, TURN LEFT INTO CHURCH STREET / OLD GREYTOWN ROAD (R33), TURN RIGHT INTO EAST STREET, TURN LEFT INTO PIETERMARITZ STREET, TURN RIGHT INTO PINE STREET, TURN RIGHT INTO BERG STREET, TO THE RANK AT THE CORNER OF RETIEF AND BERG STREET, DIRECT AND RETURN.

FROM APPROVED TAXI RANK IN BERG STREET (RANK NO.2) TO APPROVED TAXI RANK IN MOPHELA

FROM BERG STREET RANK (NO. 2), RIGHT INTO EAST STREET, WHICH BECOMES ECHO ROAD, INTO AND ALONG ORTHMANN ROAD, INTO AND ALONG N3, INTO 2385 AND INTO 2400 ADET ROCCED TO APPROVED TAXI RANK IN MOPHELA (AT THE CORNER OF MEYIWA ROAD AND SANKONTSHE AND MOPHELA ROAD), DIRECT AND RETURN.

12.3 22068T22068T00050938 - ESTON TO MID ILLOVO

FROM APPROVED TAXI RANK IN ESTON (P21), TURN INTO R603, MID ILLOVO, PROCEED TO TAXI RANK AT SPAR, PASS ISMONT JABULA STORE AND KWA MATHIKANI STORE, DIRECT AND RETURN

FROM APPROVED TAXI RANK IN MID ILLOVO, INTO R603, PROCEED TOWARDS APPROVED TAXI RANK IN ESTON (P21), DIRECT AND RETURN 22068T2209WC10050935 - ESTON TAXI RANK (P21) TO ISIPINGO 12.4

INBOUND.

FROM APPROVED TAXI RANK AT ESTON (P21) INTO UMBUMBULU ROAD (R603), TURN LEFT AT FOLWENI OFF-RAMP AND INTO ISIPINGO, AT INTERSECTION OF ISIPINGO MAIN ROAD, TURN LEFT INTO ISIPINGO TAXI RANK, OPPOSITE ISIPINGO RAILWAY STATION, DIRECT AND RETURN

FROM APPROVED TAXI RANK IN ISIPINGO (OPPOSITE ISIPINGO RAILWAY STATION), TURN RIGHT INTO ISIPINGO INTERSECTION AND PROCEED TOWARDS UMBUMBULU ROAD (R603) AND PROCEED TO APPROVED TAXI RANK AT ESTON (P21), DIRECT AND RETURN.

12.5 220B58220B5900165789 - ESTON TAXI RANK TO CAMPERDOWN

FROM APPROVED TAXI RANK AT ESTON CORNER OF D72 AND R603 TURN RIGHT AT R603, PICK UP PASSENGERS AT 1 THALA TREVERTON FARM, INGOMANKULU, KILLARNEY AND THEN TURN RIGHT TO D103 OLD MAIN ROAD TO CAMPERDOWN CROSS OVER TO VANDER PLAK SQUARE PROCEED TO CAMPERDOWN TAXI RANK, DROP OFF AND PICK UP PASSENGERS TO ESTON TAXI RANK.

12.6 22065H2206LS00165791 - MOPHELA TO DURBAN

FROM APPROVED TAXI RANK AT MOPHELA TURN LEFT TO MR430 MAIN ROAD. TURN RIGHT TO HAMMARSDALE MAIN ROAD (M50N) PASS HAMMARSDALE INDUSTRIAL AREA PROCEED AND TURN RIGHT TO N3 STRAIGHT TO DURBAN, DROP PASSENGERS AT BRICKFIELD, PROCEED TO TOLLGATE INTO TOLLGATE ROAD. AFTER TOLLGATE ROAD AT THE BUS STOP, DROP PASSENGERS THEN TURN RIGHT TO CENTENARY ROAD DROP PASSENGERS AT BEREA ROAD (STATION) THEN TURN TO SYDNEY ROAD, TURN LEFT TO WEST STRAAT TO THEATRE LANK (STAND NO 137) MOPHELA TAXI RANK OFF AND LOAD PASSENGERS

12.7 22065H2206RK00165794 - MOPHELA TO PINETOWN

FROM APPROVED TAXI RANK AT MOPHELA TURN LEFT TO MR430 MAIN ROAD TURN RIGHT TO HAMMARSDALE MAIN ROAD (M50N) AND PASS GEORGEDALE RIGHT TO N3 TO DURBAN, TURN LEFT TO M13 OFF RAMP TO PINETOWN TURN LEFT TO OLD MAIN ROAD, CROSS THE ROBOT THEN DROP PASSENGERS AT THE BUS STOP OPPOSITE MIDAS (NORTHLANE BUILDING) THE TURN BACK TO MOPHELA TAXI RANK.

FROM APPROVED TAXI RANK AT ESTON TURN RIGHT TO D72 THEN TURN LEFT TO MR430 PASS MOPHELA, SANKONTSHE, TURN RIGHT TO HAMMERSDALE MAIN ROAD (M50N) PASS GEORGEDALE, HAMMERDALE INDUSTRIAL AREA, STRAIGHT TO N3, TURN RIGHT TO DURBAN, TURN LEFT TO M13 OLD MAIN ROAD PINETOWN AND CROSS ANDERSON ROAD AFTER ROBOT AT THE BUS STOP OPPOSITE MIDAS AT (NORTHLANE BUILDING) DROP PASSENGERS THEN TURN BACK AT ESTON TAXI RANK



LGKZNG43-2023-JAN

**REGION: ALL** 

12.9 220B582206LS00165804 - ESTON TO DURBAN

FROM APPROVED TAXI RANK AT ESTON TURN RIGHT TO D72 AND TURN LEFT TO MR430 PASS MOPHELA, SANKONTSHE, GEORGEDALE AND HAMMERSDALE (M50N) INDUSTRIAL AREA STRAIGHT TO N3 DRIVE TO OFF LOADING AT BRICKFIELD BUS STOP, PROCEED TO TOLL GATE AND THEN CROSS TILL GATE ROAD AND DROP PASSENGERSK, THEN TURN LEFT TO SYDNEY ROAD, TURN LEFT TO WEST STREET, TURN LEFT TO BROOK STREET, THEN RIGHT TO THEATRE LANE (STAND NO 137) MOPHELA ESTON RANK OFF LOAD AND LOAD PASSENGERS, THEN TURN BACK AND JOIN WEST STREET, TURN LEFT TO RUSSEL STREET THEN BACK TO ESTON TAXI RANK.

12.10 220B5822068T10165806 - ESTON TO PIETERMARITZBURG

FROM APPROVED TAXI RANK AT ESTON AT D72 TURN RIGHT TO R603 TURN RIGHT TO D103 OLD MAIN ROAD CAMPERDOWN, CROSS OVER TO VANDER PLANK SQUARE PROCEED TO CAMPERDOWN TAXI RANK PICK UP AND DROP OFF PASSENGERS, BACK ONTO R103 TOWARDS UMLAAS ROAD AND JOIN N3 TURN LEFT INTO CHURCH STREET OLD GREYTOWN ROAD R33 TURN RIGHT INTO EAST STREET, RETIEF AND BERG STREET (EMATSHENI) PICK UP PASSENGERS AND RE-TURN.

FROM APPROVED TAXI RANK IN BERG STREET (RANK NO2) TO APPROVED TAXI RANK IN MOPHELA.

12.11 2100H322068T00050937 - ESTON RANK (P21) TO MOPHELA.

OUTBOUND: FROM APPROVED TAXI RANK IN ESTON (P21), TURN RIGHT INTO (D72) MOPHELA ROAD, VIA NJOBOKAZI DRIVE, PROCEED TO MOPHELA

ALTERNATIVELY, TURN RIGHT TO MEYIWA ROAD TO MCOYI AT MPUMALANGA TAXI RANK, DIRECT AND RETURN.

INBOUND: FROM APPROVED TAXI RANK IN MOPHELA (430), INTO MOPHELA ROAD VIA NJOBOKAZI, INTO P489, PROCEED TOWARDS TAXI RANK AT ESTON (P21).



12.7

12.8

## **GAZETTE**

LGKZNG43-2023-JAN

**REGION: ALL** 

1)	Application Number: APP0149020	2)	Gazette Number: LGKZNG43-2023-JAN
3)	Applicant: MD LUSWAZI ID NO. 8410075796089 Association: TUGELA FERRY TAXI ASSOCIATION	4)	Applicant Address: P.O BOX 93 TUGELA FERRY 3010
5)	Existing Licence Holder: NOT APPLICABLE ID NO. NOT APPLICABLE	6)	Existing Licence Holder Address: NOT APPLICABLE
7)	Type of application: NEW OPERATING LICENCE	8)	Operating Licence Number: NOTAVAILABLE
9)	Vehicle Type: MINIBUS	10)	1 X 15 (SEATED) + 0 (STANDING)
11)	Region: UMZINYATHI		
12.1	196RCN8500T620 - FROM TUGELA FERRY TAXI RANK, TURN LEFT WITH R3 MBANGWENI, OPHATE, OPHATE, THEN TURN LEFT WITH P73 TO R74, THEN WITH RETIEF, TURN LEFT WITH BELL STREET, TURN RIGHT WITH VOORTR WITH PASSENGERS USING THE SAME ROUTE.	TURN R	RIGHT WITH R74 STRAIGHT TO RETIEF STREET, THEN TURN LEFT
12.2	196RCN8500T636 - FROM TUGELA FERRY TAXI RANK TURN LEFT INTO R33 STATION, CARRY ON WITH R33 TO WILSON STREET TILL SECOND ROBOTS TURN LEFT TO DUNDEE TAXI RANK, DROP OFF AND PICK UP AND RETURN	, TURN L	LEFT INTO WILSON STREET, TURN WITH VICTORIA STREET, THEN
12.3	196RCN8500T644 - FROM TUGELA FERRY TAXI RANK TURN LEFT INTO R33 PASS MANDLENI, PICK UP AND DROP PASS KWAPARAFFINI STRAIGHT TO		
12.4	196RCN8500T660 - FROM TUGELA FERRY TAXI RANK TURN RIGHT INTO R3 TURN LEFT WITH P281, PASS GUNJANA PICK AND DROP AT MILWENI AREA ROUTE		
12.5	2202C722068T10052777 - TUGELA FERRY TO PIETERMARITZBURG FROM APPROVED TAXI RANK IN TUGELA FERRY INTO R33 PASS GREYTOV PIETERMARITZBURG TAXI RANK, RETURN ALONG FORWARD ROUTE IN RE		NEW HANOVER INTO OLD GREYTOWN ROAD INTO
12.6	2202DH1205GJ10052783 - TUGELA FERRY TO JOHANNESBURG: FROM APPROVED RANK IN TUGELA FERRY PASS POMEROY, DUNDEE PAS: HEIDELBURG INTO N3 PROCEED TO JOHANNESBURG TAXI RANK OFFLOAI		
			·

2202DH2202DH00052781 - TUGELA FERRY TO POMEROY FROM APPROVED TAXI RANK IN TUGELA FERRY INTO R33 AND PROCEED TO POMEROY TAXI RANK, RETURN ALONG THE SAME ROUTE.

2202DH2206LS10052782 - TUGELA FERRY TO DURBAN
FROM APPROVED TAXI RANK IN TUGELA FERRY INTO R33 PASS GREYTOWN PASS NEW HANOVER INTO OLD GREYTOWN ROAD INTO N3 DROP OFF
PASSENGERS ONLY AT PINETOWN M13, BACK INTO N3 INTO ALICE STREET DROP AND LOAD PASSENGERS, RETURN ALONG THE FORWARD ROUTE
IN RESERVE.



OFFLOAD AND LOAD AND RETURN ALONG THE SAME ROUTE.

# **GAZETTE**

LGKZNG43-2023-JAN

1)	Application Number: APP0149022	2)	Gazette Number: LGKZNG43-2023-JAN	
3)	Applicant: TK MAHLABA ID NO. 8106045936082 Association: TUGELA FERRY TAXI ASSOCIATION	4)	Applicant Address: KWADUNGAMAZI AREA TUGELA FERRY 3010	
5)	Existing Licence Holder: NOT APPLICABLE ID NO. NOT APPLICABLE	6)	Existing Licence Holder Address: NOT APPLICABLE	
7)	Type of application: NEW OPERATING LICENCE	8)	Operating Licence Number: NOTAVAILABLE	
9)	Vehicle Type: MINIBUS	10)	1 X 15 (SEATED) + 0 (STANDING)	
11)	Region: UMZINYATHI			
12.1	196RCN8500T620 - FROM TUGELA FERRY TAXI RANK, TURN LEFT WITH F MBANGWENI, OPHATE, OPHATE, THEN TURN LEFT WITH P73 TO R74, THE WITH RETIEF, TURN LEFT WITH BELL STREET, TURN RIGHT WITH VOORT WITH PASSENGERS USING THE SAME ROUTE.	EN TURN R	IGHT WITH R74 STRAIGHT TO RETIEF STREET, THEN TURN LEFT	
12.2	196RCN8500T644 - FROM TUGELA FERRY TAXI RANK TURN LEFT INTO R3 PASS MANDLENI, PICK UP AND DROP PASS KWAPARAFFINI STRAIGHT TO			
12.3	196RCN8500T652 - FROM TUGELA FERRY TAXI RANK TURN RIGHT WITH R33 PASS HOSPITAL TO NGIDI, THEN TURN WITH D1363 PASS STHUBENI PICK UP AND DROP PASS GUNJANA UP TO MLILWENI AREA OF MZWENI DROP OFF AND PICK UP AND RETURN BACK USING THE SAME ROUTE UP TO TUGELA FERRY TAXI RANK.			
12.4	2202C722068T10052777 - TUGELA FERRY TO PIETERMARITZBURG FROM APPROVED TAXI RANK IN TUGELA FERRY INTO R33 PASS GREYTOWN, PASS NEW HANOVER INTO OLD GREYTOWN ROAD INTO PIETERMARITZBURG TAXI RANK, RETURN ALONG FORWARD ROUTE IN REVERSE.			
12.5	2202DH1205GJ10052783 - TUGELA FERRY TO JOHANNESBURG: FROM APPROVED RANK IN TUGELA FERRY PASS POMEROY, DUNDEE PA HEIDELBURG INTO N3 PROCEED TO JOHANNESBURG TAXI RANK OFFLO	SS NEW CA	ASTLE PASS VOLKSRUST, STANDERTON PASS BALFOUR INTO AND RETURN ALONG THE FORWARD ROUTE IN RESERVE.	
12.6	2202DH2202DH00052781 - TUGELA FERRY TO POMEROY FROM APPROVED TAXI RANK IN TUGELA FERRY INTO R33 AND PROCEED	О ТО РОМЕ	POY TAXI RANK, RETURN ALONG THE SAME ROUTE.	
12.7	2202DH2206LS10052782 - TUGELA FERRY TO DURBAN FROM APPROVED TAXI RANK IN TUGELA FERRY INTO R33 PASS GREYTO PASSENGERS ONLY AT PINETOWN M13, BACK INTO N3 INTO ALICE STRE IN RESERVE.			
12.8	KZPRERC2712750 - FROM TUGELA FERRY TAXI TURN RIGHT INTO R33 PA R33 TO WILSON STREET R68, TURN LEFT INTO SMITH STREET PROCEED			



LGKZNG43-2023-JAN

**REGION: ALL** 

Application Number: APP0149024

3) Applicant: FC LANGA ID NO. 7407290333087

Association: POMEROY TAXI ASSOCIATION

Existing Licence Holder: NOT APPLICABLE 5)

**ID NO.** NOT APPLICABLE

Type of application: NEW OPERATING LICENCE 7)

Vehicle Type: MINIBUS 9) Region: UMZINYATHI 11)

Gazette Number: LGKZNG43-2023-JAN 2)

4) Applicant Address: **POMEROY** 

**Existing Licence Holder Address:** 6) NOT APPLICABLE

8) **Operating Licence Number: NOTAVAILABLE** 

1 X 15 (SEATED) + 0 (STANDING) 10)

2001BC11008Z10053076 - APPROVED ROUTES POMEROY TAXI ASSOCIATION POMEROY TO JOHANNESBURG:
ALTERNATIVE 1 FROM: POMEROY TAXI RANK (SHEPSTONE STREET) TURN RIGHT INTO R33 POMEROY FOLLOW R33 TO HELPMEKAAR, FOLLOW R33
TO WILSON STREET, DUNDEE, FROM WILSON ST TURN LEFT INTO VICTORIA STREET (R68), FROM VICTORIA STREET TURN RIGHT INTO KARL
LANDMAN STREET (R68), FROM KARL LANDMAN STREET FOLLOW R68, FROM R68 TURN RIGHT INTO R621, FOLLOW R621 TO HATTINGSPRUIT, FROM
HATTINGSPRUIT FOLLOW R621 TO DANNHAUSER, FROM DANNHAUSER FOLLOW R621 TO N11 TURN RIGHT ONTO N11 FOLLOW N11 TO NEWCASTLE,
FROM NEWCASTLE TURN LEFT ONTO R34 (MEMEL), FOLLOW R34 TO MEMEL, FOLLOW R34 TO VREDE, FOLLOW R34 TO COMELIA (R103), FOLLOW
R103 TO VILLERS, FROM VILLERS TURN RIGHT ONTO N3, FOLLOW N3 TO HEIDELBURG, FOLLOW N3 TO JOHANNESBURG, FROM N3 TURN LEFT ONTO
M2, FROM M2 OFF- RAMP ONTO SIEMERT ROAD (M31), FROM SIMERT ROAD (M31) FOLLOW INTO END STREET, FROM END STREET OFF RAMP ONTO
ANDERSON STREET, FROM ANDERSON STREET TO NUGGET STREET, FROM NUGGET STREET TURN LEFT INTO COMMISSIONER STREET, FROM DEVILLERS
STREET TURN LEFT INTO WANDERERS, FROM WANDERERS TURN LEFT INTO NOORD STREET JOHANNESBURG RAILWAY STATION TAXI RANK. 12.1

RETURN, POMEROY TO JOHANNESBURG

RETURN. POMEROY TO JOHANNESBURG.
ALTERNATIVE 2 FROM POMEROY TAXI RANK (SHEPSTONE STREET) TURN RIGHT INTO R33 POMEROY, FOLLOW R33 TO HELPMEKAAR, FOLLOW R33
TO WILSON STREET, DUNDEE, FROM WILSON STREET TURN LEFT INTO VICTORIA STREET (R68), FROM VICTORIA STREET TURN RIGHT INTO KARL
LANDMAN STREET (R68), FROM KARL LANDMAN STREET FOLLOW R68, FROM R68 TURN RIGHT INTO R621 FOLLOW R621 TO HATTINGSPRUIT, FROM
HATTINGSPRUIT FOLLOW R621 TO DANNHAUSER, FROM DANNHAUSER FOLLOW R621 TO N11, TURN RIGHT N11, FOLLOW N117O NEWCASTLE
BYPASS, FROM NEWCASTLE BYPASS FOLLOW N11 TO VOLKSRUS (LAINGSNEK STREET), FROM LAINGSNEK STREET TURN LEFT INTO JOUBERT
STREET, FROM JOUBERT STREET TURN RIGHT INTO DAN PIENAAR STREET (R543), FROM DAN PIENAAR STREET TURN RIGHT ONTO R23 FOLLOW R23
TO STANDERTON (BOTHA STREET), FROM BOTHA STREET TURN LEFT INTO LOMBAARD STREET, FROM LOMBAARD STREET TURN LEFT INTO KROG
STREET, FROM KROG STREET EXIT STANDERTON ON R23 FOLLOW R23 PAS GREYLINGSTAD, FOLLOW R23 RS BALFOUR, FOLLOW R23 TO HEILDELBURG, AT HEILDELBURG TURN RIGHT ONTO N3 JOHANNESBURG, FOLLOW N3 TO JOHANNESBURG, FROM N3 TURN LEFT ONTO M2, FROM M2 OFF RAMP ONTO SIEMERT ROAD (M31), FROM SIEMERT ROAD (M31) FOLLOW INTO END STREET

12.2 2001BC2001BC00053078 - POMEROY TO TUGELA FERRY

FROM POMEROY TAXI (SHEPSTONE STREET) TURN LEFT ONTO R33 FOLLOW R33 TO TUGELA FERRY TAXI RANK OFF- LOAD & LOAD AND RETURN

12.3 2001BC2207BP10053084 - POMEROY TO DUNDEE

> FROM POMEROY TAXI RANK (SHEPSTONE STREET) TURN LEFT ONTO R33 FOLLOW R33 TO HELPMEKAAR, FOLLOW R33 TO WILSON STREET, DUNDEE, FROM WILSON STREET (R68) TURN RIGHT INTO VICTORIA STREET (R68), FROM VICTORIA STREET (R68) TURN LEFT INTO TAXI RANK OFF LOCAL AND LOAD AND RETURN.

KZNNRCBC601NS115122 - FROM POMEROY TAXI RANK (SHEPSTONE STREET) TURN LEFT INTO R33, TURN RIGHT P363(EMZWENI) PASS EMSITHA OFF LOAD AND LOAD, ENTANYEZULU OFF LOAD AND LOAD, STRAIGHT TO MACHIJANE ROAD OFF LOAD AND LOAD, MKHAMU OFF LOAD AND LOAD, TURN RIGHT TO KWALIDIMBI OFF LOAD AND LOAD AND RETURN USING THE SAME ROUTE. 12.4

KZNNRCBC601NS115153 - FROM POMEROY TAXI RANK TURN RIGHT INTO R33, FOLLOW R33 PASS BHOVINI TURN LEFT TO P32 OFF LOAD AND LOAD. 12.5 PASS MOZANE OFF LOAD AND LOAD, KWAMAYITHANQAZE OFF LOAD AND LOAD, FOLLOW HELPMEKAAR ROAD (P32) AND TURN LEFT P361 PASS DOUGLUS OFF LOAD AND LOAD, STRAIGHT TO ELENGE OFF LOAD AND LOAD AND RETURN BACK USING THE SAME ROUTE.

12.6

KZNNRCBC601NS115184 - POMEROY TO EMTHALENI FROM POMEROY TAXI RANK TURN LEFT INTO R33, FOLLOW R33 AND TURN LEFT D2287, PASS GORDIN OFF LOAD AND LOAD, GO STRAIGHT WITH D2287 TO STARS OFF LOAD AND LOAD, PASS EMTHALENI OFF LOAD AND LOAD AND RETURN USING THE SAME ROUTE.

KZNNRCBC601NS115215 - FROM POMEROY TAXI RANK TURN LEFT INTO R33, FOLLOW R33, TURN RIGHT INTO P281, FOLLOW P281 PASS ESTHUBINI PICK AND DROP, FOLLOW P281 PASS KWASHANGASE PICK AND DROP, FOLLOW P281 PASS GUNJANE OFF LOAD AND LOAD, FOLLOW P281 PASS KWAMNYOVU PICK AND DROP, PASS EZWENI, PASS KWANOGEJANE, KWAKHATHELA OFF LOAD AND LOAD UP TO EMANGWENI, ESDIBE PICK AND 12.7 DROP AND RETURN USING THE SAME ROUTE.

KZNNRCBC601NS115246 - POMEROY TO EMZENI 12.8

FROM POMEROY TAXI RANK (SHEPSTONE STREET) TURN LEFT INTO R33, FOLLOW R33 THEN TURN RIGHT INTO P281 PASS ESTHUBINI OFFLOAD AND LOAD, FOLLOW P281 TO KWASHANGASE PICK AND DROP, FOLLOW P281 PASS KWAMNYOVU OFFLOAD AND LOAD, PASS EMZWENI PICK AND DROP AND RETURN USING THE SAME ROUTE.

KZNNRCBC601NS115277 - FROM POMEROY TAXI RANK (SHEPSTONE STREET) TURN LEFT INTO R33 FOLLOW R33 TO ROAD FOUR PICK AND DROP, PASS GWAMANDA PICK AND DROP, PASS MAKHANKANE PICK AND DROP, PASS MQAWENI PICK AND DROP, PASS CHWAKA THEN TURN LEFT INTO D1273 FOLLOW D1273 PASS EMBONGOLWENI PICK AND DROP, PASS ESKHALENI PICK AND DROP PASS ESDAKENI PICK AND DROP, PASS KWATHISINI PICK AND DROP, PASS KWATHISINI UP TO KWANOCOMBOSHE PICK AND DROP AND RETURN BACK USING THE SAME ROUTE. 12.9

KZNNRCBC601NS115308 - FROM POMEROY TAXI RANK (SHEPSTONE STREET) TURN LEFT INTO R33 FOLLOW R33 UP TO ROAD FOUR PICK AND DROF 12.10 GWAMANDA PICK AND DROP, PASS MAKHANKANE PICK AND DROP, PASS MQAWENI PICK AND DROP, PASS CHWAKA THEN TURN LEFT INTO D1273 FOLLOW D1273 PASS EMBONGOLWENI PICK AND DROP, PASS ESKHALENI THAN TURN RIGHT TO KWAGXOBANYAWO PICK AND DROP AND RETURN USING THE SAME ROUTE

KZPRERC2802371 - POMEROY TO EMAHLABA
FROM POMEROY TAXI RANK (SHEPSTONE STREET) TURN LEFT INTO R33 FOLLOW R33 TO ROUD FOUR PICK AND DROP TURN LEFT INTO P365
GWAMANDA PICK AND DROP PASS MAKHANKANE THEN TURN LEFT P365 PASS NTILI PICK AND DROP PASS EHAWINI, EMNGENI, EMAZABELA,
EMAHLABA PICK AND DROP AND RETURN BACK USING THE SAME ROUTE.

KZPRERC2802420 - POMEROY TO OTHAME 12.12

FROM POMEROY TAXI RANK (SHEPSTONE STREE) TURN LEFT INTO R33 FOLLOW R33 TO ROAD FOUR PICK AND DROP, FOLLOW GWAMANDA PICK AND DROP, PASS MAKHANKANE PICK AND DROP, PASS MOAWENI PICK AND DROP, PASS CHWAKA THEN TURN LEFT INTO D1273 FOLLOW D1273 PASS EMBONGOLWENI PASS ESIKHALENI PICK AND DROP FOLLOW D1273 THEN TURN RIGHT KWADUMA PICK AND DROP PASS OSIZWENI PICK AND DROP PASS EMAWELE PICK AND DROP UP TO OTHAME PICK AND DROP AND RETURN BACK USING THE SAME ROUTE.



LGKZNG43-2023-JAN

**REGION: ALL** 

12.13 KZPRERC2802469 - POMEROY TO GREYTOWN
FROM GREYTOWN TAXI RANK (SHEPSTONE STREET) TURN LEFT INTO R33 FOLLOW R33 PASS TUGELA FERRY PASS KOPI, PASS KEATES DRIFT,
PASS NGOME AND DROP OFF, FOLLOW R33 THEN TURN RIGHT INTO R74, FOLLOW R74 AND TURN LEFT INTO BELL STREET AND TURN LEFT INTO
SARGEANT STREET UP TO GREYTOWN TAXI RANK DROP OFF AND PICK UP AND RETURN USING THE SAME ROUTE.



LGKZNG43-2023-JAN

1)	Application Number: APP0149025	2)	Gazette Number: LGKZNG43-2023-JAN		
3)	Applicant: SM MADONDO ID NO. 7201105739087 Association: TUGELA FERRY TAXI ASSOCIATION	4)	Applicant Address: P.O BOX418 TUGELA FERRY 3010		
5)	Existing Licence Holder: NOT APPLICABLE ID NO. NOT APPLICABLE	6)	Existing Licence Holder Address: NOT APPLICABLE		
7)	Type of application: NEW OPERATING LICENCE	8)	Operating Licence Number: NOTAVAILABLE		
9)	Vehicle Type: MINIBUS	10)	1 X 15 (SEATED) + 0 (STANDING)		
11)	Region: UMZINYATHI				
12.1	1 196RCN8500T620 - FROM TUGELA FERRY TAXI RANK, TURN LEFT WITH R33 TO KWA-KOPI, THEN KWAKOPI TURN RIGHT WITH P128 PASS MBANGWENI, OPHATE, OPHATE, THEN TURN LEFT WITH P73 TO R74, THEN TURN RIGHT WITH R74 STRAIGHT TO RETIEF STREET, THEN TURN LEF WITH RETIEF, TURN LEFT WITH BELL STREET, TURN RIGHT WITH VOORTREKKER STREET TO WEENEN TAXI RANK DROP OFF AND RETURN BACK WITH PASSENGERS USING THE SAME ROUTE.				
12.2	196RCN8500T636 - FROM TUGELA FERRY TAXI RANK TURN LEFT INTO RS STATION, CARRY ON WITH R33 TO WILSON STREET TILL SECOND ROBO TURN LEFT TO DUNDEE TAXI RANK, DROP OFF AND PICK UP AND RETUR	TŚ, TURN L	EFT INTO WILSON STREET, TURN WITH VICTORIA STREET, THEN		
12.3	196RCN8500T644 - FROM TUGELA FERRY TAXI RANK TURN LEFT INTO R PASS MANDLENI, PICK UP AND DROP PASS KWAPARAFFINI STRAIGHT TO				
12.4	196RCN8500T652 - FROM TUGELA FERRY TAXI RANK TURN RIGHT WITH R33 PASS HOSPITAL TO NGIDI, THEN TURN WITH D1363 PASS STHUBENI PICI UP AND DROP PASS GUNJANA UP TO MLILWENI AREA OF MZWENI DROP OFF AND PICK UP AND RETURN BACK USING THE SAME ROUTE UP TO TUGELA FERRY TAXI RANK.				
12.5	2202C722068T10052777 - TUGELA FERRY TO PIETERMARITZBURG FROM APPROVED TAXI RANK IN TUGELA FERRY INTO R33 PASS GREYTOWN, PASS NEW HANOVER INTO OLD GREYTOWN ROAD INTO PIETERMARITZBURG TAXI RANK, RETURN ALONG FORWARD ROUTE IN REVERSE.				
12.6	2202DH1205GJ10052783 - TUGELA FERRY TO JOHANNESBURG: FROM APPROVED RANK IN TUGELA FERRY PASS POMEROY, DUNDEE PASS NEW CASTLE PASS VOLKSRUST, STANDERTON PASS BALFOUR INTO HEIDELBURG INTO N3 PROCEED TO JOHANNESBURG TAXI RANK OFFLOAD, LOAD AND RETURN ALONG THE FORWARD ROUTE IN RESERVE.				
12.7	2202DH2202DH00052781 - TUGELA FERRY TO POMEROY FROM APPROVED TAXI RANK IN TUGELA FERRY INTO R33 AND PROCEED TO POMEROY TAXI RANK, RETURN ALONG THE SAME ROUTE.				
12.8	2202DH2206LS10052782 - TUGELA FERRY INTO R33 AND PROCEED TO FOMENOT TAXI HANK, RETORN ALONG THE SAME ROOTE.  2202DH2206LS10052782 - TUGELA FERRY INTO R33 PASS GREYTOWN PASS NEW HANOVER INTO OLD GREYTOWN ROAD INTO N3 DROP OFF PASSENGERS ONLY AT PINETOWN M13, BACK INTO N3 INTO ALICE STREET DROP AND LOAD PASSENGERS, RETURN ALONG THE FORWARD ROUTE IN RESERVE.				

12.12



OFFLOAD AND LOAD AND RETURN ALONG THE SAME ROUTE.

# **GAZETTE**

LGKZNG43-2023-JAN

**REGION: ALL** 

	Province of Kwazuiu-Natai		
1)	Application Number: APP0149028	2)	Gazette Number: LGKZNG43-2023-JAN
3)	Applicant: TM SOKHELA ID NO. 7602106502087 Association: TUGELA FERRY TAXI ASSOCIATION	4)	Applicant Address: P.O BOX141 TUGELA FERRY 3010
5)	Existing Licence Holder: NOT APPLICABLE ID NO. NOT APPLICABLE	6)	Existing Licence Holder Address: NOT APPLICABLE
7)	Type of application: NEW OPERATING LICENCE	8)	Operating Licence Number: NOTAVAILABLE
9)	Vehicle Type: MINIBUS	10)	1 X 15 (SEATED) + 0 (STANDING)
11)	Region: UMZINYATHI		
12.1	196RCN8500T620 - FROM TUGELA FERRY TAXI RANK, TURN LEFT WIT MBANGWENI, OPHATE, OPHATE, THEN TURN LEFT WITH P73 TO R74, WITH RETIEF, TURN LEFT WITH BELL STREET, TURN RIGHT WITH VOC WITH PASSENGERS USING THE SAME ROUTE.	THEN TURN R	IGHT WITH R74 STRAIGHT TO RETIEF STREET, THEN TURN LEFT
12.2	196RCN8500T636 - FROM TUGELA FERRY TAXI RANK TURN LEFT INTO STATION, CARRY ON WITH R33 TO WILSON STREET TILL SECOND ROE TURN LEFT TO DUNDEE TAXI RANK, DROP OFF AND PICK UP AND RET	BOTŚ, TURN L	EFT INTO WILSON STREET, TURN WITH VICTORIA STREET, THEN
12.3	196RCN8500T644 - FROM TUGELA FERRY TAXI RANK TURN LEFT INTO PASS MANDLENI, PICK UP AND DROP PASS KWAPARAFFINI STRAIGHT		
12.4	196RCN8500T652 - FROM TUGELA FERRY TAXI RANK TURN RIGHT WIT UP AND DROP PASS GUNJANA UP TO MLILWENI AREA OF MZWENI DR TUGELA FERRY TAXI RANK.		
12.5	196RCN8500T660 - FROM TUGELA FERRY TAXI RANK TURN RIGHT INT TURN LEFT WITH P281, PASS GUNJANA PICK AND DROP AT MILWENI A ROUTE		
12.6	2202C722068T10052777 - TUGELA FERRY TO PIETERMARITZBURG FROM APPROVED TAXI RANK IN TUGELA FERRY INTO R33 PASS GREY PIETERMARITZBURG TAXI RANK, RETURN ALONG FORWARD ROUTE I		NEW HANOVER INTO OLD GREYTOWN ROAD INTO
12.7	2202DH1205GJ10052783 - TUGELA FERRY TO JOHANNESBURG: FROM APPROVED RANK IN TUGELA FERRY PASS POMEROY, DUNDEE HEIDELBURG INTO N3 PROCEED TO JOHANNESBURG TAXI RANK OFF		
12.8	2202DH2202DH00052781 - TUGELA FERRY TO POMEROY FROM APPROVED TAXI RANK IN TUGELA FERRY INTO R33 AND PROCI	EED TO POME	EROY TAXI RANK, RETURN ALONG THE SAME ROUTE.
12.9	2202DH2206LS10052782 - TUGELA FERRY TO DURBAN FROM APPROVED TAXI RANK IN TUGELA FERRY INTO R33 PASS GREY PASSENGERS ONLY AT PINETOWN M13, BACK INTO N3 INTO ALICE ST IN RESERVE.		
12.10	OPHATHE AREA THEN TURN LEFT INT R74 PASS MHLUMBA, PASS BUS LEFT INTO BELL STREET AND TURN LEFT INTO VALLEY STREET, TURN	SANI, PASS KV I RIGHT INTO	WA-NHLIWE TURN INTO REIEF STRAIGHT TO WEENEN THEN TURN TAXI RANK AND RETURN ALONG THE SAME ROUTE.
12.11	KZPRERC2712652 - FROM TUGELA FERRY TAXI TURN LEFT INTO CARF MHLANGANE, PASS JOLWAYO, PASS MASHUNKA, PASS NKASENI INTO AND RETURN ALONG THE SAME ROUTE.		
	WE PICK AND DROP PASSENGERS TO AND FROM.		

KZPRERC2712750 - FROM TUGELA FERRY TAXI TURN RIGHT INTO R33 PASS TO POMEROY, PASS POMEROY VIA R33 TO HELPMEKAAR, CARRY ON R33 TO WILSON STREET R68, TURN LEFT INTO SMITH STREET PROCEED TO DUNDEE TAXI RANK.



LGKZNG43-2023-JAN

**REGION: ALL** 

Application Number: APP0149029

Applicant: NK KHUMALO 3) ID NO. 5705140820084

Association: POMEROY TAXI ASSOCIATION

Existing Licence Holder: NOT APPLICABLE 5)

**ID NO.** NOT APPLICABLE

Type of application: NEW OPERATING LICENCE 7)

Vehicle Type: MINIBUS 9) Region: UMZINYATHI 11)

Gazette Number: LGKZNG43-2023-JAN 2)

4) Applicant Address: **POMEROY** 

**Existing Licence Holder Address:** 6) NOT APPLICABLE

8) **Operating Licence Number: NOTAVAILABLE** 

1 X 15 (SEATED) + 0 (STANDING) 10)

2001BC11008Z10053076 - APPROVED ROUTES POMEROY TAXI ASSOCIATION POMEROY TO JOHANNESBURG:
ALTERNATIVE 1 FROM: POMEROY TAXI RANK (SHEPSTONE STREET) TURN RIGHT INTO R33 POMEROY FOLLOW R33 TO HELPMEKAAR, FOLLOW R33
TO WILSON STREET, DUNDEE, FROM WILSON ST TURN LEFT INTO VICTORIA STREET (R68), FROM VICTORIA STREET TURN RIGHT INTO KARL
LANDMAN STREET (R68), FROM KARL LANDMAN STREET FOLLOW R68, FROM R68 TURN RIGHT INTO R621, FOLLOW R621 TO HATTINGSPRUIT, FROM
HATTINGSPRUIT FOLLOW R621 TO DANNHAUSER, FROM DANNHAUSER FOLLOW R621 TO N11 TURN RIGHT ONTO N11 FOLLOW N11 TO NEWCASTLE,
FROM NEWCASTLE TURN LEFT ONTO R34 (MEMEL), FOLLOW R34 TO MEMEL, FOLLOW R34 TO VREDE, FOLLOW R34 TO COMELIA (R103), FOLLOW
R103 TO VILLERS, FROM VILLERS TURN RIGHT ONTO N3, FOLLOW N3 TO HEIDELBURG, FOLLOW N3 TO JOHANNESBURG, FROM N3 TURN LEFT ONTO
M2, FROM M2 OFF- RAMP ONTO SIEMERT ROAD (M31), FROM SIMERT ROAD (M31) FOLLOW INTO END STREET, FROM END STREET OFF RAMP ONTO
ANDERSON STREET, FROM ANDERSON STREET TO NUGGET STREET, FROM NUGGET STREET TURN LEFT INTO COMMISSIONER STREET, FROM DEVILLERS
STREET TURN LEFT INTO WANDERERS, FROM WANDERERS TURN LEFT INTO NOORD STREET JOHANNESBURG RAILWAY STATION TAXI RANK. 12.1

RETURN, POMEROY TO JOHANNESBURG

RETURN. POMEROY TO JOHANNESBURG.
ALTERNATIVE 2 FROM POMEROY TAXI RANK (SHEPSTONE STREET) TURN RIGHT INTO R33 POMEROY, FOLLOW R33 TO HELPMEKAAR, FOLLOW R33
TO WILSON STREET, DUNDEE, FROM WILSON STREET TURN LEFT INTO VICTORIA STREET (R68), FROM VICTORIA STREET TURN RIGHT INTO KARL
LANDMAN STREET (R68), FROM KARL LANDMAN STREET FOLLOW R68, FROM R68 TURN RIGHT INTO R621 FOLLOW R621 TO HATTINGSPRUIT, FROM
HATTINGSPRUIT FOLLOW R621 TO DANNHAUSER, FROM DANNHAUSER FOLLOW R621 TO N11, TURN RIGHT N11, FOLLOW N117O NEWCASTLE
BYPASS, FROM NEWCASTLE BYPASS FOLLOW N11 TO VOLKSRUS (LAINGSNEK STREET), FROM LAINGSNEK STREET TURN LEFT INTO JOUBERT
STREET, FROM JOUBERT STREET TURN RIGHT INTO DAN PIENAAR STREET (R543), FROM DAN PIENAAR STREET TURN RIGHT ONTO R23 FOLLOW R23
TO STANDERTON (BOTHA STREET), FROM BOTHA STREET TURN LEFT INTO LOMBAARD STREET, FROM LOMBAARD STREET TURN LEFT INTO KROG
STREET, FROM KROG STREET EXIT STANDERTON ON R23 FOLLOW R23 PAS GREYLINGSTAD, FOLLOW R23 RS BALFOUR, FOLLOW R23 TO HEILDELBURG, AT HEILDELBURG TURN RIGHT ONTO N3 JOHANNESBURG, FOLLOW N3 TO JOHANNESBURG, FROM N3 TURN LEFT ONTO M2, FROM M2 OFF RAMP ONTO SIEMERT ROAD (M31), FROM SIEMERT ROAD (M31) FOLLOW INTO END STREET

12.2 2001BC2001BC00053078 - POMEROY TO TUGELA FERRY

FROM POMEROY TAXI (SHEPSTONE STREET) TURN LEFT ONTO R33 FOLLOW R33 TO TUGELA FERRY TAXI RANK OFF- LOAD & LOAD AND RETURN

12.3 2001BC2207BP10053084 - POMEROY TO DUNDEE

> FROM POMEROY TAXI RANK (SHEPSTONE STREET) TURN LEFT ONTO R33 FOLLOW R33 TO HELPMEKAAR, FOLLOW R33 TO WILSON STREET, DUNDEE, FROM WILSON STREET (R68) TURN RIGHT INTO VICTORIA STREET (R68), FROM VICTORIA STREET (R68) TURN LEFT INTO TAXI RANK OFF LOCAL AND LOAD AND RETURN.

KZNNRCBC601NS115122 - FROM POMEROY TAXI RANK (SHEPSTONE STREET) TURN LEFT INTO R33, TURN RIGHT P363(EMZWENI) PASS EMSITHA OFF LOAD AND LOAD, ENTANYEZULU OFF LOAD AND LOAD, STRAIGHT TO MACHIJANE ROAD OFF LOAD AND LOAD, MKHAMU OFF LOAD AND LOAD, TURN RIGHT TO KWALIDIMBI OFF LOAD AND LOAD AND RETURN USING THE SAME ROUTE. 12.4

KZNNRCBC601NS115153 - FROM POMEROY TAXI RANK TURN RIGHT INTO R33, FOLLOW R33 PASS BHOVINI TURN LEFT TO P32 OFF LOAD AND LOAD. 12.5 PASS MOZANE OFF LOAD AND LOAD, KWAMAYITHANQAZE OFF LOAD AND LOAD, FOLLOW HELPMEKAAR ROAD (P32) AND TURN LEFT P361 PASS DOUGLUS OFF LOAD AND LOAD, STRAIGHT TO ELENGE OFF LOAD AND LOAD AND RETURN BACK USING THE SAME ROUTE.

12.6

KZNNRCBC601NS115184 - POMEROY TO EMTHALENI FROM POMEROY TAXI RANK TURN LEFT INTO R33, FOLLOW R33 AND TURN LEFT D2287, PASS GORDIN OFF LOAD AND LOAD, GO STRAIGHT WITH D2287 TO STARS OFF LOAD AND LOAD, PASS EMTHALENI OFF LOAD AND LOAD AND RETURN USING THE SAME ROUTE.

KZNNRCBC601NS115215 - FROM POMEROY TAXI RANK TURN LEFT INTO R33, FOLLOW R33, TURN RIGHT INTO P281, FOLLOW P281 PASS ESTHUBINI PICK AND DROP, FOLLOW P281 PASS KWASHANGASE PICK AND DROP, FOLLOW P281 PASS GUNJANE OFF LOAD AND LOAD, FOLLOW P281 PASS KWAMNYOVU PICK AND DROP, PASS EZWENI, PASS KWANOGEJANE, KWAKHATHELA OFF LOAD AND LOAD UP TO EMANGWENI, ESDIBE PICK AND 12.7 DROP AND RETURN USING THE SAME ROUTE.

KZNNRCBC601NS115246 - POMEROY TO EMZENI 12.8

FROM POMEROY TAXI RANK (SHEPSTONE STREET) TURN LEFT INTO R33, FOLLOW R33 THEN TURN RIGHT INTO P281 PASS ESTHUBINI OFFLOAD AND LOAD, FOLLOW P281 TO KWASHANGASE PICK AND DROP, FOLLOW P281 PASS KWAMNYOVU OFFLOAD AND LOAD, PASS EMZWENI PICK AND DROP AND RETURN USING THE SAME ROUTE.

KZNNRCBC601NS115277 - FROM POMEROY TAXI RANK (SHEPSTONE STREET) TURN LEFT INTO R33 FOLLOW R33 TO ROAD FOUR PICK AND DROP, PASS GWAMANDA PICK AND DROP, PASS MAKHANKANE PICK AND DROP, PASS MQAWENI PICK AND DROP, PASS CHWAKA THEN TURN LEFT INTO D1273 FOLLOW D1273 PASS EMBONGOLWENI PICK AND DROP, PASS ESKHALENI PICK AND DROP PASS ESDAKENI PICK AND DROP, PASS KWATHISINI PICK AND DROP, PASS KWATHISINI UP TO KWANOCOMBOSHE PICK AND DROP AND RETURN BACK USING THE SAME ROUTE. 12.9

KZNNRCBC601NS115308 - FROM POMEROY TAXI RANK (SHEPSTONE STREET) TURN LEFT INTO R33 FOLLOW R33 UP TO ROAD FOUR PICK AND DROF 12.10 GWAMANDA PICK AND DROP, PASS MAKHANKANE PICK AND DROP, PASS MQAWENI PICK AND DROP, PASS CHWAKA THEN TURN LEFT INTO D1273 FOLLOW D1273 PASS EMBONGOLWENI PICK AND DROP, PASS ESKHALENI THAN TURN RIGHT TO KWAGXOBANYAWO PICK AND DROP AND RETURN USING THE SAME ROUTE

KZPRERC2802371 - POMEROY TO EMAHLABA
FROM POMEROY TAXI RANK (SHEPSTONE STREET) TURN LEFT INTO R33 FOLLOW R33 TO ROUD FOUR PICK AND DROP TURN LEFT INTO P365
GWAMANDA PICK AND DROP PASS MAKHANKANE THEN TURN LEFT P365 PASS NTILI PICK AND DROP PASS EHAWINI, EMNGENI, EMAZABELA,
EMAHLABA PICK AND DROP AND RETURN BACK USING THE SAME ROUTE.

KZPRERC2802420 - POMEROY TO OTHAME 12.12

FROM POMEROY TAXI RANK (SHEPSTONE STREE) TURN LEFT INTO R33 FOLLOW R33 TO ROAD FOUR PICK AND DROP, FOLLOW GWAMANDA PICK AND DROP, PASS MAKHANKANE PICK AND DROP, PASS MOAWENI PICK AND DROP, PASS CHWAKA THEN TURN LEFT INTO D1273 FOLLOW D1273 PASS EMBONGOLWENI PASS ESIKHALENI PICK AND DROP FOLLOW D1273 THEN TURN RIGHT KWADUMA PICK AND DROP PASS OSIZWENI PICK AND DROP PASS EMAWELE PICK AND DROP UP TO OTHAME PICK AND DROP AND RETURN BACK USING THE SAME ROUTE.



LGKZNG43-2023-JAN

**REGION: ALL** 

KZPRERC2802469 - POMEROY TO GREYTOWN
FROM GREYTOWN TAXI RANK (SHEPSTONE STREET) TURN LEFT INTO R33 FOLLOW R33 PASS TUGELA FERRY PASS KOPI, PASS KEATES DRIFT,
PASS NGOME AND DROP OFF, FOLLOW R33 THEN TURN RIGHT INTO R74, FOLLOW R74 AND TURN LEFT INTO BELL STREET AND TURN LEFT INTO
SARGEANT STREET UP TO GREYTOWN TAXI RANK DROP OFF AND PICK UP AND RETURN USING THE SAME ROUTE. 12.13



LGKZNG43-2023-JAN

**REGION: ALL** 

Application Number: APP0149050

3) Applicant: TM MKHIZE

ID NO. 7404040711084
Association: POMEROY TAXI ASSOCIATION

Existing Licence Holder: NOT APPLICABLE 5)

**ID NO.** NOT APPLICABLE

Type of application: NEW OPERATING LICENCE 7)

Vehicle Type: MINIBUS 9) Region: UMZINYATHI 11)

Gazette Number: LGKZNG43-2023-JAN 2)

4) Applicant Address: **POMEROY** 

**Existing Licence Holder Address:** 6) NOT APPLICABLE

8) **Operating Licence Number: NOTAVAILABLE** 

1 X 15 (SEATED) + 0 (STANDING) 10)

2001BC11008Z10053076 - APPROVED ROUTES POMEROY TAXI ASSOCIATION POMEROY TO JOHANNESBURG:
ALTERNATIVE 1 FROM: POMEROY TAXI RANK (SHEPSTONE STREET) TURN RIGHT INTO R33 POMEROY FOLLOW R33 TO HELPMEKAAR, FOLLOW R33
TO WILSON STREET, DUNDEE, FROM WILSON ST TURN LEFT INTO VICTORIA STREET (R68), FROM VICTORIA STREET TURN RIGHT INTO KARL
LANDMAN STREET (R68), FROM KARL LANDMAN STREET FOLLOW R68, FROM R68 TURN RIGHT INTO R621, FOLLOW R621 TO HATTINGSPRUIT, FROM
HATTINGSPRUIT FOLLOW R621 TO DANNHAUSER, FROM DANNHAUSER FOLLOW R621 TO N11 TURN RIGHT ONTO N11 FOLLOW N11 TO NEWCASTLE,
FROM NEWCASTLE TURN LEFT ONTO R34 (MEMEL), FOLLOW R34 TO MEMEL, FOLLOW R34 TO VREDE, FOLLOW R34 TO COMELIA (R103), FOLLOW
R103 TO VILLERS, FROM VILLERS TURN RIGHT ONTO N3, FOLLOW N3 TO HEIDELBURG, FOLLOW N3 TO JOHANNESBURG, FROM N3 TURN LEFT ONTO
M2, FROM M2 OFF- RAMP ONTO SIEMERT ROAD (M31), FROM SIMERT ROAD (M31) FOLLOW INTO END STREET, FROM END STREET OFF RAMP ONTO
ANDERSON STREET, FROM ANDERSON STREET TO NUGGET STREET, FROM NUGGET STREET TURN LEFT INTO COMMISSIONER STREET, FROM DEVILLERS
STREET TURN LEFT INTO WANDERERS, FROM WANDERERS TURN LEFT INTO NOORD STREET JOHANNESBURG RAILWAY STATION TAXI RANK. 12.1

RETURN, POMEROY TO JOHANNESBURG

RETURN. POMEROY TO JOHANNESBURG.
ALTERNATIVE 2 FROM POMEROY TAXI RANK (SHEPSTONE STREET) TURN RIGHT INTO R33 POMEROY, FOLLOW R33 TO HELPMEKAAR, FOLLOW R33
TO WILSON STREET, DUNDEE, FROM WILSON STREET TURN LEFT INTO VICTORIA STREET (R68), FROM VICTORIA STREET TURN RIGHT INTO KARL
LANDMAN STREET (R68), FROM KARL LANDMAN STREET FOLLOW R68, FROM R68 TURN RIGHT INTO R621 FOLLOW R621 TO HATTINGSPRUIT, FROM
HATTINGSPRUIT FOLLOW R621 TO DANNHAUSER, FROM DANNHAUSER FOLLOW R621 TO N11, TURN RIGHT N11, FOLLOW N117O NEWCASTLE
BYPASS, FROM NEWCASTLE BYPASS FOLLOW N11 TO VOLKSRUS (LAINGSNEK STREET), FROM LAINGSNEK STREET TURN LEFT INTO JOUBERT
STREET, FROM JOUBERT STREET TURN RIGHT INTO DAN PIENAAR STREET (R543), FROM DAN PIENAAR STREET TURN RIGHT ONTO R23 FOLLOW R23
TO STANDERTON (BOTHA STREET), FROM BOTHA STREET TURN LEFT INTO LOMBAARD STREET, FROM LOMBAARD STREET TURN LEFT INTO KROG
STREET, FROM KROG STREET EXIT STANDERTON ON R23 FOLLOW R23 PAS GREYLINGSTAD, FOLLOW R23 RS BALFOUR, FOLLOW R23 TO HEILDELBURG, AT HEILDELBURG TURN RIGHT ONTO N3 JOHANNESBURG, FOLLOW N3 TO JOHANNESBURG, FROM N3 TURN LEFT ONTO M2, FROM M2 OFF RAMP ONTO SIEMERT ROAD (M31), FROM SIEMERT ROAD (M31) FOLLOW INTO END STREET

12.2 2001BC2001BC00053078 - POMEROY TO TUGELA FERRY

FROM POMEROY TAXI (SHEPSTONE STREET) TURN LEFT ONTO R33 FOLLOW R33 TO TUGELA FERRY TAXI RANK OFF- LOAD & LOAD AND RETURN

12.3 2001BC2207BP10053084 - POMEROY TO DUNDEE

> FROM POMEROY TAXI RANK (SHEPSTONE STREET) TURN LEFT ONTO R33 FOLLOW R33 TO HELPMEKAAR, FOLLOW R33 TO WILSON STREET, DUNDEE, FROM WILSON STREET (R68) TURN RIGHT INTO VICTORIA STREET (R68), FROM VICTORIA STREET (R68) TURN LEFT INTO TAXI RANK OFF LOCAL AND LOAD AND RETURN.

KZNNRCBC601NS115122 - FROM POMEROY TAXI RANK (SHEPSTONE STREET) TURN LEFT INTO R33, TURN RIGHT P363(EMZWENI) PASS EMSITHA OFF LOAD AND LOAD, ENTANYEZULU OFF LOAD AND LOAD, STRAIGHT TO MACHIJANE ROAD OFF LOAD AND LOAD, MKHAMU OFF LOAD AND LOAD, TURN RIGHT TO KWALIDIMBI OFF LOAD AND LOAD AND RETURN USING THE SAME ROUTE. 12.4

KZNNRCBC601NS115153 - FROM POMEROY TAXI RANK TURN RIGHT INTO R33, FOLLOW R33 PASS BHOVINI TURN LEFT TO P32 OFF LOAD AND LOAD. 12.5 PASS MOZANE OFF LOAD AND LOAD, KWAMAYITHANQAZE OFF LOAD AND LOAD, FOLLOW HELPMEKAAR ROAD (P32) AND TURN LEFT P361 PASS DOUGLUS OFF LOAD AND LOAD, STRAIGHT TO ELENGE OFF LOAD AND LOAD AND RETURN BACK USING THE SAME ROUTE.

12.6

KZNNRCBC601NS115184 - POMEROY TO EMTHALENI FROM POMEROY TAXI RANK TURN LEFT INTO R33, FOLLOW R33 AND TURN LEFT D2287, PASS GORDIN OFF LOAD AND LOAD, GO STRAIGHT WITH D2287 TO STARS OFF LOAD AND LOAD, PASS EMTHALENI OFF LOAD AND LOAD AND RETURN USING THE SAME ROUTE.

KZNNRCBC601NS115215 - FROM POMEROY TAXI RANK TURN LEFT INTO R33, FOLLOW R33, TURN RIGHT INTO P281, FOLLOW P281 PASS ESTHUBINI PICK AND DROP, FOLLOW P281 PASS KWASHANGASE PICK AND DROP, FOLLOW P281 PASS GUNJANE OFF LOAD AND LOAD, FOLLOW P281 PASS KWAMNYOVU PICK AND DROP, PASS EZWENI, PASS KWANOGEJANE, KWAKHATHELA OFF LOAD AND LOAD UP TO EMANGWENI, ESDIBE PICK AND 12.7 DROP AND RETURN USING THE SAME ROUTE.

KZNNRCBC601NS115246 - POMEROY TO EMZENI 12.8

FROM POMEROY TAXI RANK (SHEPSTONE STREET) TURN LEFT INTO R33, FOLLOW R33 THEN TURN RIGHT INTO P281 PASS ESTHUBINI OFFLOAD AND LOAD, FOLLOW P281 TO KWASHANGASE PICK AND DROP, FOLLOW P281 PASS KWAMNYOVU OFFLOAD AND LOAD, PASS EMZWENI PICK AND DROP AND RETURN USING THE SAME ROUTE.

KZNNRCBC601NS115277 - FROM POMEROY TAXI RANK (SHEPSTONE STREET) TURN LEFT INTO R33 FOLLOW R33 TO ROAD FOUR PICK AND DROP, PASS GWAMANDA PICK AND DROP, PASS MAKHANKANE PICK AND DROP, PASS MQAWENI PICK AND DROP, PASS CHWAKA THEN TURN LEFT INTO D1273 FOLLOW D1273 PASS EMBONGOLWENI PICK AND DROP, PASS ESKHALENI PICK AND DROP PASS ESDAKENI PICK AND DROP, PASS KWATHISINI PICK AND DROP, PASS KWATHISINI UP TO KWANOCOMBOSHE PICK AND DROP AND RETURN BACK USING THE SAME ROUTE. 12.9

KZNNRCBC601NS115308 - FROM POMEROY TAXI RANK (SHEPSTONE STREET) TURN LEFT INTO R33 FOLLOW R33 UP TO ROAD FOUR PICK AND DROF 12.10 GWAMANDA PICK AND DROP, PASS MAKHANKANE PICK AND DROP, PASS MQAWENI PICK AND DROP, PASS CHWAKA THEN TURN LEFT INTO D1273 FOLLOW D1273 PASS EMBONGOLWENI PICK AND DROP, PASS ESKHALENI THAN TURN RIGHT TO KWAGXOBANYAWO PICK AND DROP AND RETURN USING THE SAME ROUTE

KZPRERC2802371 - POMEROY TO EMAHLABA
FROM POMEROY TAXI RANK (SHEPSTONE STREET) TURN LEFT INTO R33 FOLLOW R33 TO ROUD FOUR PICK AND DROP TURN LEFT INTO P365
GWAMANDA PICK AND DROP PASS MAKHANKANE THEN TURN LEFT P365 PASS NTILI PICK AND DROP PASS EHAWINI, EMNGENI, EMAZABELA,
EMAHLABA PICK AND DROP AND RETURN BACK USING THE SAME ROUTE.

KZPRERC2802420 - POMEROY TO OTHAME 12.12

FROM POMEROY TAXI RANK (SHEPSTONE STREE) TURN LEFT INTO R33 FOLLOW R33 TO ROAD FOUR PICK AND DROP, FOLLOW GWAMANDA PICK AND DROP, PASS MAKHANKANE PICK AND DROP, PASS MOAWENI PICK AND DROP, PASS CHWAKA THEN TURN LEFT INTO D1273 FOLLOW D1273 PASS EMBONGOLWENI PASS ESIKHALENI PICK AND DROP FOLLOW D1273 THEN TURN RIGHT KWADUMA PICK AND DROP PASS OSIZWENI PICK AND DROP PASS EMAWELE PICK AND DROP UP TO OTHAME PICK AND DROP AND RETURN BACK USING THE SAME ROUTE.

12.13



**GAZETTE** 

LGKZNG43-2023-JAN

**REGION: ALL** 

KZPRERC2802469 - POMEROY TO GREYTOWN
FROM GREYTOWN TAXI RANK (SHEPSTONE STREET) TURN LEFT INTO R33 FOLLOW R33 PASS TUGELA FERRY PASS KOPI, PASS KEATES DRIFT,
PASS NGOME AND DROP OFF, FOLLOW R33 THEN TURN RIGHT INTO R74, FOLLOW R74 AND TURN LEFT INTO BELL STREET AND TURN LEFT INTO
SARGEANT STREET UP TO GREYTOWN TAXI RANK DROP OFF AND PICK UP AND RETURN USING THE SAME ROUTE.



LGKZNG43-2023-JAN

**REGION: ALL** 

Application Number: APP0149051

Applicant: RM HLOPHE 3) ID NO. 8002115274084

Association: ZAMUKUTHULA TAXI ASSOCIATION

Existing Licence Holder: NOT APPLICABLE 5)

**ID NO.** NOT APPLICABLE

Type of application: NEW OPERATING LICENCE 7)

Vehicle Type: MINIBUS 9)

Region: UGU-OGWINI 11)

2) Gazette Number: LGKZNG43-2023-JAN

4) Applicant Address: IZINGOLWENI

**Existing Licence Holder Address:** NOT APPLICABLE 6)

Operating Licence Number: NOTAVAILABLE 8)

1 X 15 (SEATED) + 0 (STANDING) 10)

12.1 2100HE2100HE00142971 - ASSISI TO PORT SHEPSTONE

> FROM ASSISI TAXI RANK, TURN LEFT ONTO ST FAITHS ROAD PROCEED ALONG ST FAITHS ROAD TOWARDS PORT SHEPSTONE, TURN RIGHT ONTO FROM ASSISI TAXI RANK, TURN LEFT ONTO ST FAITHS ROAD PROCEED ALONG ST FAITHS ROAD TOWARDS PORT SHEPSTONE, TURN RIGHT ONTO BOSTON DRIFT ROAD CROSS UMZIMKHULU RIVER, TURN LEFT TO KOIN UMZIMKHULU SUGAR MILL ROAD TOWARDS PORT SHEPSTONE TAXI AN BACK STOPPING POINTS: FROM ASSISI TAXI RANK MGOLOMI TURN LEFT ONTO ST FAITHS ROAD, PICKING UP AND DROPPING OF PASSENGERS IN THE FOLLOWING AREAS: ASSISI, MANGQUZUKA SCHOOL, KWAMAVUNGUZA, CHIEF ROAD, MPAKAMENI, KWA MCHUNU, VUSHABA, GREENSIDE ESILENGENI, MPONGWANE ZULU, STINI, SHESHISA, MAKHOWENI, TURN LEFT MASIDAWANE, LOUISIANA, THANELA, EBRIDGINI, ESIBHANANENI, EZIMBALINI, PORT SHEPSTONE, AN BACK ALTERNATIVE: ASSISI TAXI RANK TO PORT SHEPSTONE VIA MARBURGFROM ASSISI TAXI RANK, TURN LEFT ONTO ST FAITHS ROAD PROCEED ALONG WITH ST FAITHS ROAD TOWARDS PORT SHEPSTONE, TUR RIGHT ONTO BOSTON DRIFT ACROSS UMZIMALULU RIVER TURN RIGHT TO JOIN UMZIMKHULU SURGER TURN LEFT ONTO NE MAIN HARING ROAD, PROCEED TOWARDS PORT SHEPSTONE, TURN LEFT PASS BYTE GARAGE, TAJ HOTEL, TURN LEFT ONTO PORT SHEPSTONE TAXI RANK AND BACK.STOPPING POINTS: FROM ASSISI TAXI RANK MGOLOMI TURN LEFT ONTO ST FAITHS ROAD, PICKING UP AND DROPPING OF PASSENGERS IN THE FOLLOWING A REAS: ASSISI TAXI RANK MGOLOMI TURN LEFT ONTO ST FAITHS ROAD, PICKING UP AND DROPPING OF PASSENGERS IN THE FOLLOWING A REAS: ASSISI TAXI RANK MGOLOMI TURN LEFT ONTO ST FAITHS ROAD, PICKING UP AND DROPPING OF PASSENGERS IN THE FOLLOWING A REAS: ASSISI, MANGQUZUKA SCHOOL, KWAMAVUNGUAC, CHIEF ROAD, MPAKAMENI, KWA MCHUNU, VUSHABA, GREENSIDE ESILENGENI, MPONGWANE ZULU, STINI, SHESHISA, MAKHOWENI, TURN LEFT MASIDAWANE, LOUISIANA, THANELA, EBRIDGINI, EMSHININI, EMTHINI, PROTEA PARK, MARBURG (TAXI RANK), BYTE GARAGE, MBANGO VALLEY, TAJ HOTEL, PORT SHEPSTONE TAXI RANK AND BACK.



LGKZNG43-2023-JAN

1)	Application Number: APP0149058	2)	Gazette Number: LGKZNG43-2023-JAN	
3)	Applicant: GT NYAWO ID NO. 5601260528088 Association: THEMBALABATHETHWA TAXI ASSOCIATION	4)	Applicant Address: P O BOX 8907 EMPANGENI 3880	
5)	Existing Licence Holder: NOT APPLICABLE ID NO. NOT APPLICABLE	6)	Existing Licence Holder Address: NOT APPLICABLE	
7)	Type of application: NEW OPERATING LICENCE	8)	Operating Licence Number: LGKZN0703000917	
9)	Vehicle Type: MINIBUS	10)	1 X 15 (SEATED) + 0 (STANDING)	
11)	Region: KING CETSHWAYO			
12.1	2207XJ22074410054668 - DONDOTHA TO MTUBATUBA FROM DONDOTHA TAXI RANK, ALONG WITH GRAVEL ROAD TO NKANYEZI, STRAIGHT, PICK UP AND DROP OFF PASSENGERS, AND PHATHANE STORE PICK UP AND DROP OFF PASSENGERS, SHWASHWENI STORE, PICK AND DROP OFF PASSENGERS, CINCI STORE, PICK UP AND DROP OFF PASSENGERS, JOIN N2 NORTH, STRAIGHT TO MTUBATUBA AND BACK ON THE SAME ROUTE AND LOAD.			
12.2	2207XJ2207W300054698 - PHATHANE TO RICHARDS BAY FROM PHATHANE STORE TO RICHARDSBAY, PASS NKANYEZI STORE, PICK UP AND DROP OFF PASSENGERS AT DONDOTHA TAXI RANK, ALONG WITH GRAVEL ROAD, PASS LAMULA VILLAGE, PICK UP AND DROP OFF PASSENGERS, CROSS TO NSELENI TOWNSHIP, PASS NSELENI TAXI RANK, STRAIGHT TO RICHARDSBAY RANK AND BACK ON THE SAME ROUTE WITH LOAD.			
12.3	2207XJ2207W300054694 - DONDOTHA TO RICHARDS BAY FROM DONDOTHA TAXI RANK TO RICHARDS BAY CBD TAXI RANK, PASS BHUBHUBHU SCHOOL, PICK UP AND DROP OFF PASSENGERS, ALONG GRAVEL ROAD, PASS THANDAZA STORE, PICK UP AND DROP OFF PASSENGERS, PROCEED TO KWAMBONAMBI VILLAGE AND ENTER TO N2 AT INTERSECTION OF MTUBATUBA AND SLOVO VILLAGE AND EMPANGENI, PROCEED TO NSELENI AND RICHARDS BAY INTERSECTION, TURN TO RICHARDS BAY TAXI RANK, PICK UP AND DROP OFF PASSENGERS.			
12.4	2207XJ2207XJ00054695 - EFUYENI TO EMPANGENI FROM EFUYENI WARD 13 VILLAGE TO EMPANGENI LOT 63 RANK, PASS MAKHWEZINI STORE, PICK UP AND DROP OFF PASSENGERS, SHAYAMOYA VILLAGE, PICK UP AND DROP OFF PASSENGERS, NTUTHUNGA VILLAGE, DONDOTHA TAXI RANK, PICK UP AND DROP OFF PASSENGERS AND BACK AT THE SAME ROUTE LOAD.			
12.5	2207XJ2207XJ00054696 - PHATHANE TO EMPANGENI FROM PHATHANE STORE TO EMPANGENI LOT 63 RANK, VIA NKANYEZI STORE, PICK UP AND DROP OFF PASSENGERS, BHUBHUBHU SCHOOL, PICK AND DROP OFF PASSENGERS, MBABE STORE, PICK UP AND DROP OFF PASSENGERS, ZONZA, PICK UP AND DROP OFF ALONG WIOTH OLD MTUBATUBA GRAVEL ROAD TO MABHUYENI STORE, STRAIGHT TO EMPANGENI, LOT 63 TAXI RANK, BACK WITH SAME ROUTE WITH LOAD.			
12.6	2207XJ2207XJ2007XJ0054697 - PHATHANE TO EMPANGENI FROM PHATHANE STORE TO EMPANGENI LOT 63 RANK, PASS NKANYEZI STORE, PICK UP AND DROP OFF PASSENGERS, BHUBHUBHU SCHOOL, PICK AND DROP OFF PASSENGERS, MBABE STORE, PICK UP AND DROP OFF PASSENGERS, ZONZA, PICK UP AND DROP OFF ALONG WIOTH OLD MTUBATUBA GRAVEL ROAD TO MABHUYENI STORE, STRAIGHT TO EMPANGENI, LOT 63 TAXI RANK, BACK WITH SAME ROUTE WITH LOAD.			



LGKZNG43-2023-JAN

**REGION: ALL** 

1) Application Number: APP0149059

Applicant: N SIBISI

3)

ID NO. 8207055602083

Association: MPUMALANGA AND DISTRICT TAXI ASSOCIATION

Existing Licence Holder: MC SIBISI 5)

ID NO. 4004205356080

2) Gazette Number: LGKZNG43-2023-JAN

4) Applicant Address: B1413 SIBISI ROAD MPUMALANGA TOWNSHIP HAMMARSDALE 3700

**Existing Licence Holder Address:** 6) B1413 MPUMALANGA T/SHIP HAMMERSDALE

3700

Type of application: DECEASED TRANSFER AND NEW OPERATING LICENCE 7)

Vehicle Type: MINIBUS TAXI

Region: DURBAN WEST 11)

Operating Licence Number: LGKZN1503000157

1 X 9-16 (SEATED) + 0 (STANDING) 10)

12.1 22065P22065F10052033 - MPUMALANGA - CAMPERDOWN.

INBOUND: FROM MPUMALANGA. ROUTE: P385, N3, P418, CHURCH STREET, VR PLANK SQUARE TO CAMPERDOWN TAXI RANK – ADJACENT TO CAMPERDOWN STATION (KPC 0021).

OUTBOUND: FROM CAMPERDOWN TAXI RANK – ADJACENT TO CAMPERDOWN STATION (KPC0021) ROUTE: VR PLANK SQUARE, SHEPSTONE, BISHOP, P418, N3, P385 TO MPUMALANGA.

22065P22068T10052032 - MPUMALANGA - PIETERMARITZBURG (VIA CHURCH STREET).

INBOUND: FROM MPUMALANGA, P385, N3, N3/P338 (UMLAAS ROAD) INTERCHANGE, N3, MARKET ROAD INTERCHANGE, N3, BHAMBATHA (GREYTOWN), CHURCH, MASUKWANA (EAST), BOOM STREET TO BOOM / RETIEF TAXI TERMINAL (KPC0013).

OUTBOUND: FROM BOOM / TAXI TERMINAL (KPC0013), BOOM STREET, MASUKWANA STREET (EAST), ECHO ROAD, ORTHMANN, N3, N3/P338 (UMLAAS ROAD), INTERCHANGE, N3, P385.

(A) P385, N3, P418, CHURCH STREET, VR PLANK SQUARE (CAMPERDOWN TAXI RANK KPX0021, VR PLANK SQUARE, SHEPSTONE, BISHOP, P418, N3 / P338 (UMLAAS ROAD) INTERCHANGE, N3, MARKET ROAD INTERCHANGE, N3, BHAMBATHA (GREYTOWN), CHURCH STREET, MASUKWANA (EAST),

(B) P385, N3, P418, CHURCH STREET, VR PLANK SQUARE (CAMPERDOWN TAXI RANK KPX 0021), VR PLANK SQUARE, SHEPSTONE, BISHOP, P418, N3 / P338 (UMLAAS ROAD), INTERCHANGE, N3, MARKET ROAD INTERCHANGE, N3, ARMITAGE, CHATTERTON, BOSHOFF, BOOM STREET, RETIEF STREET, PIETERMARITZ STREET, PINE STREET, BOOM STREET.

ALTERNATIVE - OUTBOUND.

(A) BOOM STREET, MASUKWANA (EAST), ECHO, ORTHMANN, N3, N3 / P338 (UMLAAS ROAD) INTERCHANGE, P418, CHURCH STREET, VR PLANK SQUARE, SHEPSTONE, BISHOP, P418, N3, P385.

ALONG MARKET ROAD, OFF-RAMP TO MARKET ROAD, ON-RAMP, ONLY OFFLOADING OF PASSENGERS IS PERMITTED. THE LOADING OF PASSENGERS ALONG THIS SECTION OF THE ROUTE IS NOT PERMITTED.



LGKZNG43-2023-JAN

**REGION: ALL** 

Application Number: APP0149078 1)

3) Applicant: MS DLAMINI ID NO. 8509081071088

Association: POMEROY TAXI ASSOCIATION

Existing Licence Holder: NOT APPLICABLE 5)

**ID NO.** NOT APPLICABLE

Type of application: NEW OPERATING LICENCE 7)

Vehicle Type: MINIBUS 9) Region: UMZINYATHI 11)

Gazette Number: LGKZNG43-2023-JAN 2)

4) Applicant Address: **POMEROY** 

**Existing Licence Holder Address:** 6)

NOT APPLICABLE

8) **Operating Licence Number: NOTAVAILABLE** 

1 X 15 (SEATED) + 0 (STANDING) 10)

2001BC11008Z10053076 - APPROVED ROUTES POMEROY TAXI ASSOCIATION POMEROY TO JOHANNESBURG:
ALTERNATIVE 1 FROM: POMEROY TAXI RANK (SHEPSTONE STREET) TURN RIGHT INTO R33 POMEROY FOLLOW R33 TO HELPMEKAAR, FOLLOW R33
TO WILSON STREET, DUNDEE, FROM WILSON ST TURN LEFT INTO VICTORIA STREET (R68), FROM VICTORIA STREET TURN RIGHT INTO KARL
LANDMAN STREET (R68), FROM KARL LANDMAN STREET FOLLOW R68, FROM R68 TURN RIGHT INTO R621, FOLLOW R621 TO HATTINGSPRUIT, FROM
HATTINGSPRUIT FOLLOW R621 TO DANNHAUSER, FROM DANNHAUSER FOLLOW R621 TO N11 TURN RIGHT ONTO N11 FOLLOW N11 TO NEWCASTLE,
FROM NEWCASTLE TURN LEFT ONTO R34 (MEMEL), FOLLOW R34 TO MEMEL, FOLLOW R34 TO VREDE, FOLLOW R34 TO COMELIA (R103), FOLLOW
R103 TO VILLERS, FROM VILLERS TURN RIGHT ONTO N3, FOLLOW N3 TO HEIDELBURG, FOLLOW N3 TO JOHANNESBURG, FROM N3 TURN LEFT ONTO
M2, FROM M2 OFF- RAMP ONTO SIEMERT ROAD (M31), FROM SIMERT ROAD (M31) FOLLOW INTO END STREET, FROM END STREET OFF RAMP ONTO
ANDERSON STREET, FROM ANDERSON STREET TO NUGGET STREET, FROM NUGGET STREET TURN LEFT INTO COMMISSIONER STREET, FROM DEVILLERS
STREET TURN LEFT INTO WANDERERS, FROM WANDERERS TURN LEFT INTO NOORD STREET JOHANNESBURG RAILWAY STATION TAXI RANK. 12.1

RETURN, POMEROY TO JOHANNESBURG

RETURN. POMEROY TO JOHANNESBURG.
ALTERNATIVE 2 FROM POMEROY TAXI RANK (SHEPSTONE STREET) TURN RIGHT INTO R33 POMEROY, FOLLOW R33 TO HELPMEKAAR, FOLLOW R33
TO WILSON STREET, DUNDEE, FROM WILSON STREET TURN LEFT INTO VICTORIA STREET (R68), FROM VICTORIA STREET TURN RIGHT INTO KARL
LANDMAN STREET (R68), FROM KARL LANDMAN STREET FOLLOW R68, FROM R68 TURN RIGHT INTO R621 FOLLOW R621 TO HATTINGSPRUIT, FROM
HATTINGSPRUIT FOLLOW R621 TO DANNHAUSER, FROM DANNHAUSER FOLLOW R621 TO N11, TURN RIGHT N11, FOLLOW N117O NEWCASTLE
BYPASS, FROM NEWCASTLE BYPASS FOLLOW N11 TO VOLKSRUS (LAINGSNEK STREET), FROM LAINGSNEK STREET TURN LEFT INTO JOUBERT
STREET, FROM JOUBERT STREET TURN RIGHT INTO DAN PIENAAR STREET (R543), FROM DAN PIENAAR STREET TURN RIGHT ONTO R23 FOLLOW R23
TO STANDERTON (BOTHA STREET), FROM BOTHA STREET TURN LEFT INTO LOMBAARD STREET, FROM LOMBAARD STREET TURN LEFT INTO KROG
STREET, FROM KROG STREET EXIT STANDERTON ON R23 FOLLOW R23 PAS GREYLINGSTAD, FOLLOW R23 RS BALFOUR, FOLLOW R23 TO HEILDELBURG, AT HEILDELBURG TURN RIGHT ONTO N3 JOHANNESBURG, FOLLOW N3 TO JOHANNESBURG, FROM N3 TURN LEFT ONTO M2, FROM M2 OFF RAMP ONTO SIEMERT ROAD (M31), FROM SIEMERT ROAD (M31) FOLLOW INTO END STREET

12.2 2001BC2001BC00053078 - POMEROY TO TUGELA FERRY

FROM POMEROY TAXI (SHEPSTONE STREET) TURN LEFT ONTO R33 FOLLOW R33 TO TUGELA FERRY TAXI RANK OFF- LOAD & LOAD AND RETURN

12.3 2001BC2207BP10053084 - POMEROY TO DUNDEE

> FROM POMEROY TAXI RANK (SHEPSTONE STREET) TURN LEFT ONTO R33 FOLLOW R33 TO HELPMEKAAR, FOLLOW R33 TO WILSON STREET, DUNDEE, FROM WILSON STREET (R68) TURN RIGHT INTO VICTORIA STREET (R68), FROM VICTORIA STREET (R68) TURN LEFT INTO TAXI RANK OFF LOCAL AND LOAD AND RETURN.

KZNNRCBC601NS115122 - FROM POMEROY TAXI RANK (SHEPSTONE STREET) TURN LEFT INTO R33, TURN RIGHT P363(EMZWENI) PASS EMSITHA OFF LOAD AND LOAD, ENTANYEZULU OFF LOAD AND LOAD, STRAIGHT TO MACHIJANE ROAD OFF LOAD AND LOAD, MKHAMU OFF LOAD AND LOAD, TURN RIGHT TO KWALIDIMBI OFF LOAD AND LOAD AND RETURN USING THE SAME ROUTE. 12.4

KZNNRCBC601NS115153 - FROM POMEROY TAXI RANK TURN RIGHT INTO R33, FOLLOW R33 PASS BHOVINI TURN LEFT TO P32 OFF LOAD AND LOAD. 12.5 PASS MOZANE OFF LOAD AND LOAD, KWAMAYITHANQAZE OFF LOAD AND LOAD, FOLLOW HELPMEKAAR ROAD (P32) AND TURN LEFT P361 PASS DOUGLUS OFF LOAD AND LOAD, STRAIGHT TO ELENGE OFF LOAD AND LOAD AND RETURN BACK USING THE SAME ROUTE.

KZNNRCBC601NS115184 - POMEROY TO EMTHALENI FROM POMEROY TAXI RANK TURN LEFT INTO R33, FOLLOW R33 AND TURN LEFT D2287, PASS GORDIN OFF LOAD AND LOAD, GO STRAIGHT WITH D2287 TO STARS OFF LOAD AND LOAD, PASS EMTHALENI OFF LOAD AND LOAD AND RETURN USING THE SAME ROUTE. 12.6

KZNNRCBC601NS115215 - FROM POMEROY TAXI RANK TURN LEFT INTO R33, FOLLOW R33, TURN RIGHT INTO P281, FOLLOW P281 PASS ESTHUBINI PICK AND DROP, FOLLOW P281 PASS KWASHANGASE PICK AND DROP, FOLLOW P281 PASS GUNJANE OFF LOAD AND LOAD, FOLLOW P281 PASS KWAMNYOVU PICK AND DROP, PASS EZWENI, PASS KWANOGEJANE, KWAKHATHELA OFF LOAD AND LOAD UP TO EMANGWENI, ESDIBE PICK AND 12.7 DROP AND RETURN USING THE SAME ROUTE.

KZNNRCBC601NS115246 - POMEROY TO EMZENI 12.8

FROM POMEROY TAXI RANK (SHEPSTONE STREET) TURN LEFT INTO R33, FOLLOW R33 THEN TURN RIGHT INTO P281 PASS ESTHUBINI OFFLOAD AND LOAD, FOLLOW P281 TO KWASHANGASE PICK AND DROP, FOLLOW P281 PASS KWAMNYOVU OFFLOAD AND LOAD, PASS EMZWENI PICK AND DROP AND RETURN USING THE SAME ROUTE.

KZNNRCBC601NS115277 - FROM POMEROY TAXI RANK (SHEPSTONE STREET) TURN LEFT INTO R33 FOLLOW R33 TO ROAD FOUR PICK AND DROP, PASS GWAMANDA PICK AND DROP, PASS MAKHANKANE PICK AND DROP, PASS MQAWENI PICK AND DROP, PASS CHWAKA THEN TURN LEFT INTO D1273 FOLLOW D1273 PASS EMBONGOLWENI PICK AND DROP, PASS ESKHALENI PICK AND DROP PASS ESDAKENI PICK AND DROP, PASS KWATHISINI PICK AND DROP, PASS KWATHISINI UP TO KWANOCOMBOSHE PICK AND DROP AND RETURN BACK USING THE SAME ROUTE. 12.9

KZNNRCBC601NS115308 - FROM POMEROY TAXI RANK (SHEPSTONE STREET) TURN LEFT INTO R33 FOLLOW R33 UP TO ROAD FOUR PICK AND DROF 12.10 GWAMANDA PICK AND DROP, PASS MAKHANKANE PICK AND DROP, PASS MQAWENI PICK AND DROP, PASS CHWAKA THEN TURN LEFT INTO D1273 FOLLOW D1273 PASS EMBONGOLWENI PICK AND DROP, PASS ESKHALENI THAN TURN RIGHT TO KWAGXOBANYAWO PICK AND DROP AND RETURN USING THE SAME ROUTE

KZPRERC2802371 - POMEROY TO EMAHLABA
FROM POMEROY TAXI RANK (SHEPSTONE STREET) TURN LEFT INTO R33 FOLLOW R33 TO ROUD FOUR PICK AND DROP TURN LEFT INTO P365
GWAMANDA PICK AND DROP PASS MAKHANKANE THEN TURN LEFT P365 PASS NTILI PICK AND DROP PASS EHAWINI, EMNGENI, EMAZABELA,
EMAHLABA PICK AND DROP AND RETURN BACK USING THE SAME ROUTE.

KZPRERC2802420 - POMEROY TO OTHAME 12.12

FROM POMEROY TAXI RANK (SHEPSTONE STREE) TURN LEFT INTO R33 FOLLOW R33 TO ROAD FOUR PICK AND DROP, FOLLOW GWAMANDA PICK AND DROP, PASS MAKHANKANE PICK AND DROP, PASS MOAWENI PICK AND DROP, PASS CHWAKA THEN TURN LEFT INTO D1273 FOLLOW D1273 PASS EMBONGOLWENI PASS ESIKHALENI PICK AND DROP FOLLOW D1273 THEN TURN RIGHT KWADUMA PICK AND DROP PASS OSIZWENI PICK AND DROP PASS EMAWELE PICK AND DROP UP TO OTHAME PICK AND DROP AND RETURN BACK USING THE SAME ROUTE.



12.13

**GAZETTE** 

LGKZNG43-2023-JAN

**REGION: ALL** 

KZPRERC2802469 - POMEROY TO GREYTOWN
FROM GREYTOWN TAXI RANK (SHEPSTONE STREET) TURN LEFT INTO R33 FOLLOW R33 PASS TUGELA FERRY PASS KOPI, PASS KEATES DRIFT,
PASS NGOME AND DROP OFF, FOLLOW R33 THEN TURN RIGHT INTO R74, FOLLOW R74 AND TURN LEFT INTO BELL STREET AND TURN LEFT INTO
SARGEANT STREET UP TO GREYTOWN TAXI RANK DROP OFF AND PICK UP AND RETURN USING THE SAME ROUTE.



LGKZNG43-2023-JAN

**REGION: ALL** 

Application Number: APP0149083 Gazette Number: LGKZNG43-2023-JAN 1) 2) 3) Applicant: MN NDHLANGAMANDLA 4) Applicant Address: ID NO. 6703160561083 O BOX 11067 Association: MASIHAMBISANE BARA BUFFALO FLATS T.A AMAJUBA NEWCASTLE 2940 Existing Licence Holder: SL MBONANE **Existing Licence Holder Address:** 5) 6) ID NO. 9407175244084 P.O BOX11067 AMAJUBA **NEWCASTLE** 2940 Type of application: NORMAL TRANSFER Operating Licence Number: LGKZN0103000096 7) 8) Vehicle Type: MINIBUS 1 X 15 (SEATED) + 0 (STANDING) 9) 10) Region: AMAJUBA 11) 2202BQ2202BQ00055680 - MDAKANE TO NEWCASTLE FROM MDAKANE TAXI RANK JOIN ROAD P272, ANNADALE MINE, ROOI POINT FARM, SHARPSTONE LAKE, KALVLAKTE, MBABANE, EMOYENI, NTENDEKA, HAALBOOM, JOIN P296 NINE MILES JOIN P283, CAVAN FARM, KWAMATHUKUZA JOIN N11 VIA EMMASOTSHENI ENTER ALLEN ST, TURN LEFT KIRKLAND STREET, TURN RIGHT VOORTREKKER ST, TURN LEFT TERMINUS ST ENTER APPROVED NEWCASTLE TAXI RANK AND RETURN. 12.1 2202BQ2100HB10055687 - NEWCASTLE TO EMPANGENI 12.2 2202BQ2100HBT0055687 - NEWCASTLE TO EMPANGENI
FROM NEWCASTLE TAXI RANK PROCEED ACROOS TERMINUS STREET INTO VOORTREKKER STREET, TURN LEFT AT KIRKLAND STREET, TURN RIGHT
AT ALLEN STREET PROCEED STRAIGHT VIA ARBOR PARK SURBURB, TURN LEFT N11 ROAD PROCEED STRAIGHT TURN RIGHT TO P483 ROAD, VIA
BLAAUBOSCH OSIZWENI TO UTRECHT, TURN RIGHT AT UTRECHT ROAD INTERSECTION ENTER R34 ROAD PROCEED STRAIGHT, TURN LEFT AT
BLOODRIVER ENTER R33 ROAD AND CROOSS ROADS STRAIGHT VIA STILWATER BP GARAGE ON ROAD TO VRYHEID, TURN RIGHT ACROSS ROADS
BEFORE ENTERING VRYHEID PROCEED ON R34 ROAD VIA VRYHEID. PROCEED STRAIGHT VIA ULUNDI, VIA MELMOTH, TURN LEFT AT ENKWALINI
NDUNDULU AREA. PROCEED STRAIGHT ON R34 ENTER EMPANGENI TAXI RANK. RETURN SAME ROUTE TO NEWCASTLE. 2202BQ22068T10055703 - NEWCASTLE TO PIETERMARITZBURG
FROM NEWCASTLE APPROVED TAXI RANK PROCEED ACROSS TERMINUS STREET, ENTER VOORTREKKER STREET, TURN LEFT TO KIRKLAND
STREET, TURN RIGHT ENTER ALLEN STREET, TURN LEFT TO N11, TURN LEFT TO HELPMEKKAR ROAD, TURN RIGHT TO PETERS ROAD THROUGH
INDUSTRIAL, TURN RIGHT TO PETERS ROAD TURN RIGHT TO COLENSO ROAD, ROAD TURN RIGHT TO N3, TURN LEFT TO EAST STREET ENTER
PIETERMARITZBURG APPROVED TAXI RANK. RETURN WITH THE SAME ROUTE TO NEWCASTLE. 12.3 12.4 2202BQ2202BQ00055682 - MDAKANE TO NEWCASTLE. FROM MDAKANE APPROVED TAXI RANK JOIN P38 ROAD PICK AND DROP KILKEEL. MFUNDWENI, FAIBREEZE JOIN P296 JOKIS. SPRINGBOK, NAAS FROM MIDARANE AFFAVED FAM HAINS JOINT 36 NOAD FICH AND DOMP KIEREEL, MFOUNDWENT, FAMBREEZE JUIN F295 JOINS, SFRINGBOK, MAAS FARM, KWARAMLAN, MAFAHLAWANE, UBUHLEBOMZINYATHI, TOP RANK P296, 42 COMPLEX OFFLOADING AND LOADING AT ALL POINTS, NINE MILES JOIN P483, CAVAN FARM PICK AND DROP PROCEED TO KWAMATHUKUZA TURN RIGHT ASIPHEPHE DRIVE. ENTER INDUSTRIAL AREA PASS N11 JOIN ALBERT STREET, TURN LEFT KIRKLAND STREET, TURN RIGHT VOORTREKER ST, TURN LEFT TERMINUS ST ENTER TAXI RANK AND RETURN TO SUTHERLAND ST, TURN LEFT YORK ST OR HOSPITAL ST AND TURN RIGHT ALLEN STREET. RESCTRICTIONS? NO RESTRICTION TO AND FROM. 12.5 2202BQ2206LS10055685 - NEWCASTLE TO DURBAN. FROM NEWCASTLE APPROVED TAXI RANK, PROCEED ACROSS TERMINUS ST, TURN RIGHT AT VOORTREKKER STREET, TURN LEFT TO KIRKLAND STREET, TURN RIGHT ENTER ALLEN STREET PROCEED STRAIGHT, TURN RIGHT TO N11, TURN LEFT TO HELPMEKKAR, TURN RIGHT TO PETERS ROAD, TURN RIGHT COLENSO ROAD, TURN LEFT TO R103, TURN LEFT TO N3, PROCEED TO MOOIRIVER TOLLGATE, MARIANHILL TOLLGATE, VIA PINETOWN. TURN LEFT TO ALICE STREET TURN LEFT TO ALBERT ROAD, UMNGENI ROAD AND OSBORN ROAD. RETURN WITH THE SAME ROUTE TO 12.6 2202BQ2207WL10055701 - NEWCSATLE TO PONGOLA. FROM NEWCASTLE TAXI RANK PROCEED STRAIGHT ACROSS TERMINUS STREET INTO VOORTREKKER STREET, TURN LEFT AT KIRKLAND STREET TURN RIGHT AT ALLEN STREET (MAIN STREET) PROCEED STRAIGHT VIA ARBOR PARK SURBURB, TURN LEFT ENTER N11 ROAD, PROCEED STRAIGHT TURN RIGHT INTO R483 VIA OSIZWENI TO UTRECH, TURN RIGHT UTRECHT ROAD INTERSECTION ENTER R34 ROAD PROCEED STRAIGHT, TURN LEFT AT BLOODRIVER ROAD INTERSECTION ENTER R33 AND R34 PROCEED STRAIGHT VIA STILWATER BP GARAGE, TURN RIGHT AT CROSS-ROAD BEFORE REACHING VRYHEID PROCEED ON R34 VIA BHEKUZULU TOWNSHIP ENTER R69 ROAD, LOUWSBURG, TURN LEFT AT ROAD INTERSECTION ENTER R66 ROAD VIA MAGUDU, TURN LEFT ENTER N2 ROAD PROCEED STRAIGHT ENTER PONGOLA TAXI RANK, RETURN SAME ROUTE TO NEWCASTLE 12.7 2202BQ2202DH10055702 - NEWCASTLE TO LADYSMITH. FROM NEWCASTLE APPROVED TAXI RANK PROCEED ACROSS TERMINUS STREET ENTER VOORTREKKER STREET, TURN LEFT AT KIRKLAND STREET, TURN RIGHT ENTER ALLEN STREET TURN RIGHT TO N11 JOIN CRAWCHAW STREET, TURN LEFT ENTERLADYSMITH APPROVED TAXI RANK RETURN WITH THE SAME ROUTE TO NEWCASTLE. 2202BS2202BQ00055826 - OSIZWENI TO KWA-MDAKANE. 12.8 FROM OSIZWENI (TOP - RANK) P296 ROAD PASS UBUHLEBOMZINYATHI.MAFAHLAWANE.KWARMLAN.NAAS FARM.SPRINGBOK.JKIS JOIN P38 ROAD FAIRBREEZE, MFUNDWENI, KILKEEL TO APPROVED MDAKANE TAXI RANK. DIRECT AND RETURN. 12.9 2207B52202BQ00189217 - KWAMDAKANE TO NEWCASTLE FROM MDAKANE APPROVED TAXI RANK JOIN P38 ROAD PICK AND DROP KILKEEL, MFUNDWENI, FAIBREEZE JOIN P296 JOKIS, SPRINGBOK, NAAS FARM, KWARAMLAN, MAFAHLAWANE, UBUHLEBOMZINYATHI, TOP RANK P296, 42 COMPLEX OFFLOADING AND LOADING AT ALL POINTS, NINE MILES JOIN P483, CAVAN FARM PICK AND DROP PROCEED TO KWAMATHUKUZA TURN RIGHT ASIPHEPHE DRIVE. ENTER INDUSTRIAL AREA PASS N11 JOIN ALBERT STREET, TURN LEFT KIRKLAND STREET, TURN RIGHT VOORTREKKER ST, TURN LEFT TERMINUS ST ENTER TAXI RANK AND RETURN TO SUTHERLAND ST, TURN LEFT YORK ST OR HOSPITAL ST AND TURN RIGHT ALLEN STREET. RESTRICTIONS: NO RESTRICTION TO AND FROM 2207B52202BQ00189222 - MDAKANE TO NEWCASTLE FROM MDAKANE APPROVED TAXI RANK JOIN P38 ROAD PICK AND DROP KILKEEL, MFUNDWENI, FAIBREEZE JOIN P296 JOKIS,SPRINGBOK, NAAS FARM, KWARAMLAN, MAFAHLAWANE, UBUHLEBOMZINYATHI, TOP RANK P296, 42 COMPLEX OFFLOADING AND LOADING AT ALL POINTS, NINE MILES JOIN P483, CAVAN FARM PICK AND DROP PROCEED TO KWA MATHUKUZA TURN RIGHT ASIPHEPHE DRIVE. ENTER INDUSTRIAL AREA PASS N11 JOIN

ALBERT STREET, TURN LEFT KIRKLAND STREET, TURN RIGHT VOORTREKKER ST, TURN LEFT TERMINUS ST ENTER TAXI RANK AND RETURN TO SUTHERLAND ST, TURN LEFT YORK ST OR HOSPITAL ST AND TURN RIGHT ALLEN STREET. RESCTRICTIONS? NO RESTRICTION TO AND FROM.



GAZETTE LGKZNG43-2023-JAN

**REGION: ALL** 

| 12.11 | 220BG82202BQ10192394 - MDAKANE TO NEWCASTLE.

FROM MDAKANE TAXI RANK JOIN ROAD P272, ANNADALE MINE, ROOI POINT FARM, SHARPSTONE LAKE, KALVLAKTE, MBABANE, EMOYENI, NTENDEKA, HAALBOOM, JOIN P296 NINE MILES JOIN P283, CAVAN FARM, KWAMATHUKUZA JOIN N11 VIA EMMASOTSHENI ENTER ALLEN ST, TURN LEFT KIRKLAND STREET, TURN RIGHT VOORTREKKER ST, TURN LEFT TERMINUS ST ENTER APPROVED NEWCASTLE TAXI RANK AND RETURN. RESTRICTION NO RESTRICTION TO AND FROM. OFFLOADING AND LOADING AT ALL POINTS.



LGKZNG43-2023-JAN

1)	Application Number: APP0149085	2)	Gazette Number: LGKZNG43-2023-JAN		
3)	Applicant: M MPANZA ID NO. 9611085840085 Association: TUGELA FERRY TAXI ASSOCIATION	4)	Applicant Address: PO BOX 12277 TUGELA FERRY		
			3010		
5)	Existing Licence Holder: NOT APPLICABLE ID NO. NOT APPLICABLE	6)	Existing Licence Holder Address: NOT APPLICABLE		
7)	Type of application: NEW OPERATING LICENCE	8)	Operating Licence Number: NOTAVAILABLE		
9)	Vehicle Type: MINIBUS	10)	1 X 15 (SEATED) + 0 (STANDING)		
11)	Region: UMZINYATHI				
12.1	196RCN8500T636 - FROM TUGELA FERRY TAXI RANK TURN LEFT INTO R33, FOLLOW R33 PASS CWAKA, PASS POMEROY, PASS HELPMEKAAR POLICE STATION, CARRY ON WITH R33 TO WILSON STREET TILL SECOND ROBOTS, TURN LEFT INTO WILSON STREET, TURN WITH VICTORIA STREET, THEN TURN LEFT TO DUNDEE TAXI RANK, DROP OFF AND PICK UP AND RETURN BACK WITH PASSENGERS USING THE SAME ROUTE.				
12.2		196RCN8500T644 - FROM TUGELA FERRY TAXI RANK TURN LEFT INTO R33, FOLLOW R33, TURN RIGHT INTO P1272 PASS SIVIVANENI PICK AND DROP, PASS MANDLENI, PICK UP AND DROP PASS KWAPARAFFINI STRAIGHT TO MANDLENI DROP OFF AND PICK UP AND RETURN USING THE SAME ROUTE			
12.3	196RCN8500T660 - FROM TUGELA FERRY TAXI RANK TURN RIGHT INTO R33 PASS HOSPITAL, PASS NGIDI PICK UP AND DROP OFF PASS CWAKA THEN TURN LEFT WITH P281, PASS GUNJANA PICK AND DROP AT MILWENI AREA OR MZWENI AND RETURN WITH THE PASSENGERS USING THE SAME ROUTE				
12.4	2202DH1205GJ10052783 - TUGELA FERRY TO JOHANNESBURG: FROM APPROVED RANK IN TUGELA FERRY PASS POMEROY, DUNDEE P. HEIDELBURG INTO N3 PROCEED TO JOHANNESBURG TAXI RANK OFFICE				
12.5	2202DH2202DH00052781 - TUGELA FERRY TO POMEROY FROM APPROVED TAXI RANK IN TUGELA FERRY INTO R33 AND PROCES	ED TO POME	EROY TAXI RANK, RETURN ALONG THE SAME ROUTE.		
12.6	2202DH2206LS10052782 - TUGELA FERRY TO DURBAN FROM APPROVED TAXI RANK IN TUGELA FERRY INTO R33 PASS GREYT PASSENGERS ONLY AT PINETOWN M13, BACK INTO N3 INTO ALICE STR IN RESERVE.				
12.7	KZPRERC2712260 - FROM TUGELA FERRY TAXI RANK TURN LEFT INTO OPHATHE AREA THEN TURN LEFT INT R74 PASS MHLUMBA, PASS BUSA LEFT INTO BELL STREET AND TURN LEFT INTO VALLEY STREET, TURN F	NI, PASS KI	WA-NHLIWE TURN INTO REIEF STRAIGHT TO WEENEN THEN TURN		



LGKZNG43-2023-JAN

1)	Application Number: APP0149086	2)	Gazette Number: LGKZNG43-2023-JAN
3)	Applicant: M MPANZA ID NO. 9611085840085 Association: TUGELA FERRY TAXI ASSOCIATION	4)	Applicant Address: PO BOX 12277 TUGELA FERRY
5)	Existing Licence Holder: NOT APPLICABLE ID NO. NOT APPLICABLE	6)	3010 Existing Licence Holder Address: NOT APPLICABLE
7)	Type of application: NEW OPERATING LICENCE	8)	Operating Licence Number: NOTAVAILABLE
9)	Vehicle Type: MINIBUS	10)	1 X 15 (SEATED) + 0 (STANDING)
11)	Region: UMZINYATHI		
12.1	196RCN8500T620 - FROM TUGELA FERRY TAXI RANK, TURN LEFT WITH F MBANGWENI, OPHATE, OPHATE, THEN TURN LEFT WITH P73 TO R74, THE WITH RETIEF, TURN LEFT WITH BELL STREET, TURN RIGHT WITH VOORT WITH PASSENGERS USING THE SAME ROUTE.	EN TURN R	RIGHT WITH R74 STRAIGHT TO RETIEF STREET, THEN TURN LEFT
12.2	196RCN8500T636 - FROM TUGELA FERRY TAXI RANK TURN LEFT INTO R3 STATION, CARRY ON WITH R33 TO WILSON STREET TILL SECOND ROBOT TURN LEFT TO DUNDEE TAXI RANK, DROP OFF AND PICK UP AND RETUR	TŚ, TURN L	LEFT INTO WILSON STREET, TURN WITH VICTORIA STREET, THEN
12.3	196RCN8500T644 - FROM TUGELA FERRY TAXI RANK TURN LEFT INTO R3 PASS MANDLENI, PICK UP AND DROP PASS KWAPARAFFINI STRAIGHT TO		
12.4	196RCN8500T660 - FROM TUGELA FERRY TAXI RANK TURN RIGHT INTO F TURN LEFT WITH P281, PASS GUNJANA PICK AND DROP AT MILWENI ARE ROUTE		
12.5	2202DH1205GJ10052783 - TUGELA FERRY TO JOHANNESBURG: FROM APPROVED RANK IN TUGELA FERRY PASS POMEROY,DUNDEE PA HEIDELBURG INTO N3 PROCEED TO JOHANNESBURG TAXI RANK OFFLO		
12.6	2202DH2202DH00052781 - TUGELA FERRY TO POMEROY FROM APPROVED TAXI RANK IN TUGELA FERRY INTO R33 AND PROCEED	D TO POME	EROY TAXI RANK, RETURN ALONG THE SAME ROUTE.
12.7	2202DH2206LS10052782 - TUGELA FERRY INTO DURBAN FROM APPROVED TAXI RANK IN TUGELA FERRY INTO R33 PASS GREYTOWN PASS NEW HANOVER INTO OLD GREYTOWN ROAD INTO N3 DROP OFF PASSENGERS ONLY AT PINETOWN M13, BACK INTO N3 INTO ALICE STREET DROP AND LOAD PASSENGERS, RETURN ALONG THE FORWARD ROUTE IN RESERVE.		



LGKZNG43-2023-JAN

1)	Application Number: APP0149087	2)	Gazette Number: LGKZNG43-2023-JAN
3)	Applicant: M MPANZA ID NO. 9611085840085 Association: TUGELA FERRY TAXI ASSOCIATION	4)	Applicant Address: PO BOX 12277 TUGELA FERRY
5)	Existing Licence Holder: NOT APPLICABLE ID NO. NOT APPLICABLE	6)	3010 Existing Licence Holder Address: NOT APPLICABLE
7)	Type of application: NEW OPERATING LICENCE	8)	Operating Licence Number: NOTAVAILABLE
9)	Vehicle Type: MINIBUS	10)	1 X 15 (SEATED) + 0 (STANDING)
11)	Region: UMZINYATHI		
12.1	196RCN8500T620 - FROM TUGELA FERRY TAXI RANK, TURN LEFT WITH R33 MBANGWENI, OPHATE, OPHATE, THEN TURN LEFT WITH P73 TO R74, THEN WITH RETIEF, TURN LEFT WITH BELL STREET, TURN RIGHT WITH VOORTRE WITH PASSENGERS USING THE SAME ROUTE.	TURN RI	GHT WITH R74 STRAIGHT TO RETIEF STREET, THEN TURN LEFT
12.2	196RCN8500T636 - FROM TUGELA FERRY TAXI RANK TURN LEFT INTO R33, STATION, CARRY ON WITH R33 TO WILSON STREET TILL SECOND ROBOTS, TURN LEFT TO DUNDEE TAXI RANK, DROP OFF AND PICK UP AND RETURN I	TURN L	EFT INTO WILSON STREET, TURN WITH VICTORIA STREET, THEN
12.3	196RCN8500T644 - FROM TUGELA FERRY TAXI RANK TURN LEFT INTO R33, PASS MANDLENI, PICK UP AND DROP PASS KWAPARAFFINI STRAIGHT TO N		
12.4	196RCN8500T660 - FROM TUGELA FERRY TAXI RANK TURN RIGHT INTO R33 TURN LEFT WITH P281, PASS GUNJANA PICK AND DROP AT MILWENI AREA ROUTE		
12.5	2202DH1205GJ10052783 - TUGELA FERRY TO JOHANNESBURG: FROM APPROVED RANK IN TUGELA FERRY PASS POMEROY,DUNDEE PASS HEIDELBURG INTO N3 PROCEED TO JOHANNESBURG TAXI RANK OFFLOAD		
12.6	2202DH2202DH00052781 - TUGELA FERRY TO POMEROY FROM APPROVED TAXI RANK IN TUGELA FERRY INTO R33 AND PROCEED T	О РОМЕ	ROY TAXI RANK, RETURN ALONG THE SAME ROUTE.
12.7	2202DH2206LS10052782 - TUGELA FERRY TO DURBAN FROM APPROVED TAXI RANK IN TUGELA FERRY INTO R33 PASS GREYTOW! PASSENGERS ONLY AT PINETOWN M13, BACK INTO N3 INTO ALICE STREET IN RESERVE.		



LGKZNG43-2023-JAN

1)	Application Number: APP0149089	2)	Gazette Number: LGKZNG43-2023-JAN
3)	Applicant: M MPANZA ID NO. 9611085840085 Association: TUGELA FERRY TAXI ASSOCIATION	4)	Applicant Address: PO BOX 12277 TUGELA FERRY
5)	Existing Licence Holder: NOT APPLICABLE ID NO. NOT APPLICABLE	6)	3010 Existing Licence Holder Address: NOT APPLICABLE
7)	Type of application: NEW OPERATING LICENCE	8)	Operating Licence Number: NOTAVAILABLE
9)	Vehicle Type: MINIBUS	10)	1 X 15 (SEATED) + 0 (STANDING)
11)	Region: UMZINYATHI		
12.1	196RCN8500T620 - FROM TUGELA FERRY TAXI RANK, TURN LEFT WITH R33 MBANGWENI, OPHATE, OPHATE, THEN TURN LEFT WITH P73 TO R74, THEN WITH RETIEF, TURN LEFT WITH BELL STREET, TURN RIGHT WITH VOORTRE WITH PASSENGERS USING THE SAME ROUTE.	TURN R	IGHT WITH R74 STRAIGHT TO RETIEF STREET, THEN TURN LEFT
12.2	196RCN8500T636 - FROM TUGELA FERRY TAXI RANK TURN LEFT INTO R33, STATION, CARRY ON WITH R33 TO WILSON STREET TILL SECOND ROBOTS, TURN LEFT TO DUNDEE TAXI RANK, DROP OFF AND PICK UP AND RETURN	TURN L	EFT INTO WILSON STREET, TURN WITH VICTORIA STREET, THEN
12.3	196RCN8500T644 - FROM TUGELA FERRY TAXI RANK TURN LEFT INTO R33, PASS MANDLENI, PICK UP AND DROP PASS KWAPARAFFINI STRAIGHT TO N		
12.4	196RCN8500T660 - FROM TUGELA FERRY TAXI RANK TURN RIGHT INTO R33 TURN LEFT WITH P281, PASS GUNJANA PICK AND DROP AT MILWENI AREA ROUTE		
12.5	2202DH1205GJ10052783 - TUGELA FERRY TO JOHANNESBURG: FROM APPROVED RANK IN TUGELA FERRY PASS POMEROY,DUNDEE PASS HEIDELBURG INTO N3 PROCEED TO JOHANNESBURG TAXI RANK OFFLOAD		
12.6	2202DH2202DH00052781 - TUGELA FERRY TO POMEROY FROM APPROVED TAXI RANK IN TUGELA FERRY INTO R33 AND PROCEED T	О РОМЕ	ROY TAXI RANK, RETURN ALONG THE SAME ROUTE.
12.7	2202DH2206LS10052782 - TUGELA FERRY TO DURBAN FROM APPROVED TAXI RANK IN TUGELA FERRY INTO R33 PASS GREYTOW! PASSENGERS ONLY AT PINETOWN M13, BACK INTO N3 INTO ALICE STREET IN RESERVE.		



LGKZNG43-2023-JAN

1)	Application Number: APP0149090	2)	Gazette Number: LGKZNG43-2023-JAN		
3)	Applicant: S MPANZA ID NO. 0005125861087 Association: TUGELA FERRY TAXI ASSOCIATION	4)	Applicant Address: P.O BOX 12277 TUGELA FERRY 3010		
5)	Existing Licence Holder: NOT APPLICABLE ID NO. NOT APPLICABLE	6)	Existing Licence Holder Address: NOT APPLICABLE		
7)	Type of application: NEW OPERATING LICENCE	8)	Operating Licence Number: NOTAVAILABLE		
9)	Vehicle Type: MINIBUS	10)	1 X 15 (SEATED) + 0 (STANDING)		
11)	Region: UMZINYATHI				
12.1	196RCN8500T620 - FROM TUGELA FERRY TAXI RANK, TURN LEFT WITH R33 TO KWA-KOPI, THEN KWAKOPI TURN RIGHT WITH P128 PASS MBANGWENI, OPHATE, OPHATE, THEN TURN LEFT WITH P73 TO R74, THEN TURN RIGHT WITH R74 STRAIGHT TO RETIEF STREET, THEN TURN LEFT WITH RETIEF, TURN LEFT WITH BELL STREET, TURN RIGHT WITH VOORTREKKER STREET TO WEENEN TAXI RANK DROP OFF AND RETURN BACK WITH PASSENGERS USING THE SAME ROUTE.				
12.2	196RCN8500T644 - FROM TUGELA FERRY TAXI RANK TURN LEFT INTO R33, FOLLOW R33, TURN RIGHT INTO P1272 PASS SIVIVANENI PICK AND DROP, PASS MANDLENI, PICK UP AND DROP PASS KWAPARAFFINI STRAIGHT TO MANDLENI DROP OFF AND PICK UP AND RETURN USING THE SAME ROUTE				
12.3	196RCN8500T660 - FROM TUGELA FERRY TAXI RANK TURN RIGHT INTO R33 PASS HOSPITAL, PASS NGIDI PICK UP AND DROP OFF PASS CWAKA THEN TURN LEFT WITH P281, PASS GUNJANA PICK AND DROP AT MILWENI AREA OR MZWENI AND RETURN WITH THE PASSENGERS USING THE SAME ROUTE				
12.4	2202DH1205GJ10052783 - TUGELA FERRY TO JOHANNESBURG: FROM APPROVED RANK IN TUGELA FERRY PASS POMEROY, DUNDEE PASS NEW CASTLE PASS VOLKSRUST, STANDERTON PASS BALFOUR INTO HEIDELBURG INTO N3 PROCEED TO JOHANNESBURG TAXI RANK OFFLOAD, LOAD AND RETURN ALONG THE FORWARD ROUTE IN RESERVE.				
12.5	2202DH2202DH00052781 - TUGELA FERRY TO POMEROY FROM APPROVED TAXI RANK IN TUGELA FERRY INTO R33 AND PROCEED TO POMEROY TAXI RANK, RETURN ALONG THE SAME ROUTE.				
12.6	2202DH2206LS10052782 - TUGELA FERRY TO DURBAN FROM APPROVED TAXI RANK IN TUGELA FERRY INTO R33 PASS GREYTOWN PASS NEW HANOVER INTO OLD GREYTOWN ROAD INTO N3 DROP OFF PASSENGERS ONLY AT PINETOWN M13, BACK INTO N3 INTO ALICE STREET DROP AND LOAD PASSENGERS, RETURN ALONG THE FORWARD ROUTE IN RESERVE.				

2)

4)

6)



## GAZETTE

LGKZNG43-2023-JAN

**REGION: ALL** 

1)	Application	Number:	APP0	149092

Applicant: S MNTUNGWA 3)

ID NO. 8505165737081

Association: TUGELA FERRY TAXI ASSOCIATION

Existing Licence Holder: NOT APPLICABLE 5)

**ID NO. NOT APPLICABLE** 

Type of application: NEW OPERATING LICENCE 7)

Region: UMZINYATHI 11)

Vehicle Type: MINIBUS 9)

8) Operating Licence Number: NOTAVAILABLE

Existing Licence Holder Address: NOT APPLICABLE

Gazette Number: LGKZNG43-2023-JAN

1 X 15 (SEATED) + 0 (STANDING) 10)

**Applicant Address:** 

**ESIDAKENI AREA** TUGELA FERRY

196RCN8500T620 - FROM TUGELA FERRY TAXI RANK, TURN LEFT WITH R33 TO KWA-KOPI, THEN KWAKOPI TURN RIGHT WITH P128 PASS MBANGWENI, OPHATE, OPHATE, THEN TURN LEFT WITH P73 TO R74, THEN TURN RIGHT WITH R74 STRAIGHT TO RETIEF STREET, THEN TURN LEFT WITH RETIEF, TURN LEFT WITH BELL STREET, TURN RIGHT WITH VOORTREKKER STREET TO WEENEN TAXI RANK DROP OFF AND RETURN BACK 12.1 WITH PASSENGERS USING THE SAME ROUTE.

196RCN8500T636 - FROM TUGELA FERRY TAXI RANK TURN LEFT INTO R33, FOLLOW R33 PASS CWAKA, PASS POMEROY, PASS HELPMEKAAR POLICE STATION, CARRY ON WITH R33 TO WILSON STREET TILL SECOND ROBOTS, TURN LEFT INTO WILSON STREET, TURN WITH VICTORIA STREET, THEN TURN LEFT TO DUNDEE TAXI RANK, DROP OFF AND PICK UP AND RETURN BACK WITH PASSENGERS USING THE SAME ROUTE. 12.2

12.3 196RCN8500T644 - FROM TUGELA FERRY TAXI RANK TURN LEFT INTO R33, FOLLOW R33, TURN RIGHT INTO P1272 PASS SIVIVANENI PICK AND DROP, PASS MANDLENI, PICK UP AND DROP PASS KWAPARAFFINI STRAIGHT TO MANDLENI DROP OFF AND PICK UP AND RETURN USING THE SAME ROUTE

196RCN8500T660 - FROM TUGELA FERRY TAXI RANK TURN RIGHT INTO R33 PASS HOSPITAL, PASS NGIDI PICK UP AND DROP OFF PASS CWAKA THEN TURN LEFT WITH P281, PASS GUNJANA PICK AND DROP AT MILWENI AREA OR MZWENI AND RETURN WITH THE PASSENGERS USING THE SAME 12.4

2202DH2202DH00052781 - TUGELA FERRY TO POMEROY 12.5 FROM APPROVED TAXI RANK IN TUGELA FERRY INTO R33 AND PROCEED TO POMEROY TAXI RANK, RETURN ALONG THE SAME ROUTE.



LGKZNG43-2023-JAN

**REGION: ALL** 

Application Number: APP0149093

Applicant: NA SIKOSANA 3)

ID NO. 8402115262081

Association: ZAMOKUHLE TAXI ASSOCIATION (PORT SHEPS)

**Existing Licence Holder:** NOT APPLICABLE **ID NO.** NOT APPLICABLE 5)

Type of application: NEW OPERATING LICENCE 7)

Vehicle Type: MINIBUS 9)

Region: UGU-OGWINI 11)

Gazette Number: LGKZNG43-2023-JAN 2)

4) Applicant Address:

> NYATHI ROAD UMLAZI **DURBAN** 4031

**Existing Licence Holder Address:** 6)

NOT APPLICABLE

**Operating Licence Number: NOTAVAILABLE** 8)

1 X 13 (SEATED) + 0 (STANDING) 10)

KZPRERC2808006 - PORT SHEPSTONE TO DURBAN FORWARD ROUTE: 12.1

FORWARD ROUTE:
FROM APPROVED TAXI RANK PORT SHEPSTONE PROCEED ALONG RYDER STREET TURN LEFT INTO DENIS SHEPSTONE STREET AND TURN RIGHT
INTO REYNOLDS STREET PROCCED AND TURN LEFT INTO CONNER STREET, PROCEED AND TURN RIGHT INTO AIKEN STREET JOIN R102 NORTH,
PROCEED ALONG R102 AFTER MHLUNGWA BRIDGE TURN RIGHT TO JOIN N2, PROCEED ALONG AND PASS SCOTTBURGH, PASS UMKOMAAS, PASS
AMANZIMTOTI AND TURN LEFT INTO M4, PROCEED ALONG N2 AND TURN LEFT INTO M4 OR TURN LEFT INTO JOINER ROAD, PROCEED AND OFF-LOAD
AT ISIPINGO, REUNION, MEGA CITY, WEMA AND PROCEED ALONG ANY TURN RIGHT INTO HIMALAYA ROAD AND TURN LEFT JOIN M4 PROCEED
ALONG M4 AND CROSS SMITH (ANTON LEMBEDE STREET), CROSS WEST STREET (DR PIXLEY KASEME) AND JOIN BROOK STREET, PROCEED TO
BANK 61A ON BROOK STREET OFF-LOAD PASSENGERS.

RANK 61A ON BHOOK STREET OFF-LOAD PASSENGERS.
RETURN ROUTE:
FROM APPROVED TAXI RANK 61A BROOK STREET PROCEED AND JOIN WEST STREET (DR PIXLEY KASEME) AND PROCEED TURN RIGHT INTO BROAD STREET AND TURN RIGHT INTO SMITH STREET (ANTON LEMBEDE) PROCEED TURN LEFT TO M4 SOUTH PROCEED AND JOIN N2 SOUTH, PROCEED ALONG N2 PASS UMTHWALUME, PROCEED TURN LEFT INTO R102, PROCEED PASS HIBBERDENE PROCEED ALONG R102 TURN RIGHT INTO AIKEN STREET LEFT INTO CONNOR STREET AND TURN RIGHT INTO RYDER

STREET LEFT INTO CONNOR STREET AND TURN RIGHT INTO REVOLD STREET TURN LEFT INTO DENIS SHEPSTONE TURN RIGHT INTO RYDER STREET, PROCEED TO APPROVED TAXI RANK PORT SHEPSTONE. NO PICK-UPS ON THE ROAD BEFORE DESTINATION.

KZPRERC2808104 - PORT SHEPSTONE TO JOHANNESBURG FORWARD ROUTE:

FORMAPPROVED TAXI RANK IN PORT SHEPSTONE PROCEED ALONG RYDER STREET TURN LEFT INTO DENIS SHEPSTON STREET AND TURN RIGHT INTO REYNOLDS STREET, TURN LEFT INTO CONNOR STREET TURN RIGHT INTO AIKEN STREET, TURN LEFT INTO R102 PROCEED AND TURN RIGHT INTO N2 PROCEED AND TURN LEFT INTO R603, PROCEED AND TURN RIGHT INTO N3, PROCEED PASS MONTROSE GARAGE, PROCEED PASS VOSLOORUS, PROCEED INTO HARROW ROAD, ANDERSON STREET TO WANDERERS STREET INTO TAXI RANK IN JOHANNESBURG. RETURN:

FROM APPROVED TAXI RANK IN WANDERERS STREET TAXI RANK IN JOHANNESBURG PROCEED TO N3. PROCEED TO PIETERMARITZBURG ALONG N3 AND TURN RIGHT INTO R603 TO UMBUMBULU TURN RIGHT INTO N2, PROCCED ALONG AND TURN LEFT INTO R102 PASS HIBBERDENE, PROCEED TURN RIGHT INTO AIKEN STREET TURN LEFT INTO CONNOR STREET RIGHT INTO REYNOLDS STREET LEFT INTO DENIS SHEPSTONE STREET RIGHT INTO RYDER STREET PROCEED TO APPROVED TAXI RANK IN PORT SHEPSTONE AND OFF-LOAD

12.3 KZPRERC2808153 - PORT SHEPSTONE TO UMZINTO FORWARD ROUTE:

FROM APPROVED TAXI RANK IN PORT SHEPSTONE PROCEED ALONG RYDER STREET TURN LEFT INTO DENIS SHEPSTONE STREET, PROCEED AND TURN RIGHT INTO WOOLY STREET AND TURN LEFT INTO CONNOR STREET AND TURN RIGHT INTO AIKEN STREET, PROCEED TURN LEFT INTO R102, PROCEED AND TURN RIGHT INTO N2 NORTH PROCEED AND TURN LEFT ISEZELA ROAD, PROCEED ALONG, PASS EMALANGENI, PROCEED STRAIGHT TURN RIGHT INTO APPROVED TAXI RANK AT UMZINTO.

TURN HIGHT INTO APPHOVED TAXI RAINK AT GWIZINTO.
RETURN:
FROM APPROVED TAXI RANK INTO UMZINTO TURN LEFT INTO UMZINTO MAIN ROAD, PROCEED ALONG INTO SEZELA ROAD, TURN RIGHT INTO N2
SOUTH PROCEED AND PASS EFAFA, MTHWALUME, HIBBERDENE, PROCEED ALONG R102 TURN RIGHT INTO AIKEN STREET AND TURN LEFT INTO
CONNOR STREET AND TURN RIGHT INTO WOOLY STREET AND LEFT INTO DENIS SHEPSTONE STREET TURN RIGHT INTO RYDER STREET STRAIGHT
INTO APPROVED TAXI RANK IN PORT SHEPSTONE AND OFF-LOAD.

12.4 KZPRERC2808202 - PORT SHEPSTONE TO LUSIKISIKI (NEW)

FROM APPROVED TAXI RANK PORT SHEPSTONE ALONG RYDER STREET TURN RIGHT INTO NELSON MANDELA DRIVE, PROCEED TURN LEFT INTO QUALITY STREET, PROCEED TURN RIGHT INTO OSCAR NERO STREET AND TURN LEFT N2, PROCEED ALONG R61 NO PICK UP ON THE ROAD, PASS AT BHUKUZINI PROCEED AND APSS AT NHLEZI, FLAGSTAFF, PLANGWENI, NKONZO, MAGWAMBU, PHAMATHOU, THANDATHO, SAINT ELIZABETH HOSPITAL PROCEED, TURN LEFT INTO APPROVED TAXI RANK LUSIKISIKI.

HE IUNN:
FROM APPROVED TAXI RANK LUSIKISIKI TURN LEFT INTO R61 NO PICK UP ON THE ROAD, PROCEED ALONG R61 NO PICK UP AT FLAGSTAFF, BIZANA,
PROCEED AND PASS AT REBOUDT, LUKHOLO, PELEPELE, SEAVIEW, PORT EDWARD, TONGASI, SOUTH BROOM TURN RIGHT INTO ALFODAVE TURN
LEFT INTO R620, PASS MARGATE, PASS SHELLY BEACH TURN LEFT INTO R103 IZOTSHA ROAD TURN RIGHT INTO R61 PROCEED AND TURN LEFT INTO
N2, PROCEED, TURN RIGHT INTO OSCAR NERO STREET TURN LEFT INTO QUALITY STREET, TURN RIGHT INTO NELSON MANDELA DRIVE, PROCEED
AND TURN LEFT INTO RYDER STREET INTO APPROVED TAXI RANK PORT SHEPSTONE AND OFF-LOAD. CONDITION: THERE IS NO PICK UP IN MARGATE ON ROUTE FROM LUSIKISIKI.

12.5 KZPRERC2808251 - PORT SHEPSTONE TO BIZANA (NEW)

FORWARD:

FORWARD:
FROM APPROVED TAXI RANK PORT SHEPSTONE INTO RYDER STREET TURN RIGHT INTO NELSON MANDELA DRIVE, PROCEED TURN LEFT INTO
QUALITY STREET AND RIGHT INTO NELSON MANDELA DRIVE, PROCEED TURN LEFT INTO QUALITY STREET AND RIGHT INTO OSCAR NERO STREET,
TURN LEFT INTO N2, PROCEED AND TURN RIGHT INTO R61 NO PICK UP OF PASSENGERS ON THE ROUTE, PROCEED ALONG R61 PASS SEA VIEW, REDOUBT, PELEPELE, PROCEED ALONG R61 AND LEFT INTO APPROVED TAXI RANK IN BIZANA AND OFF-LOAD. RETURN:

FROM APPROVED TAXI RANK BIZANA INTO R61 PROCEED ALONG R61 NO PICKING UP PASSENGERS BEFORE REACHING PORT SHEPSTONE TAXI RANK LEFT INTO N2 PROCEED TURN RIGHT INTO OSCAR NERO STREET AND TURN LEFT INTO QUALITY STREET, PROCEED TURN RIGHT INTO NELSON MANDELA DRIVE AND TURN LEFT INTO RYDER STREET AND INTO APPROVED TAXI RANK PORT SHEPSTONE AND OFF-LOAD.



LGKZNG43-2023-JAN

**REGION: ALL** 

#### 12.6 KZPRERC2808300 - PORT SHEPSTONE TO PIETERMARITZBURG (NEW)

FORWARD:
FROM APPROVED TAXI RANK PORT SHEPSTONE PROCEED ALONG RYDER STREET TURN LEFT INTO DENIS SHEPSTONE STREET, PROCEED TURN
RIGHT WOOLY STREET, PROCEED AND TURN RIGHT INTO AIKEN STREET, PROCEED TURN LEFT INTO R102, PROCEED TURN RIGHT INTO N2,
PROCEED AND TURN LEFT INTO R603, PROCEED AND TURN RIGHT INTO N3, NO PICK UP ON ROUTE TO PIETERMARITZBURG, TAKE OFF RAMP AT
BHAMBATHA ROAD (OLD GREYTOWN ROAD) TURN LEFT CHURCH STREET, LEFT INTO OLD MARKET TAXI RANK, DROP PASSENGERS.

#### 12.7 KZPRERC2808349 - PORT SHEPSTONE TO UMZIMKHULU (NEW)

FORM APPROVED TAXI RANK PORT SHEPSTONE INTO RYDER STREET TURN RIGHT INTO NELSON MANDELA DRIVE, PROCEED TURN RIGHT INTO N2 AND PROCEED ALONG, NO PICKING UP PASSENGERS, TURN RIGHT INTO R56, PROCEED AND PASS AT MBIZWENI HOSPITAL, PASS AT RIETVLEI PROCEED TO APPROVED TAXI RANK UMZIMKHULU AND OFF-LOAD PASSENGERS.

RETURN:
FROM APPROVED TAXI RANK UMZIMKHULU TURN INTO R56 PROCEED ALONG R56 TURN LEFT INTO N2, PROCEED PASS HARDING, PROCEED PASS IZINGOLWENI, MURCHISON, BHOBHOYI, MARBURG, PROCEED AND TURN LEFT INTO NELSON MANDELA DRIVE TURN LEFT INTO RYDER STREET AND INTO APPROVED TAXI RANK PORT SHEPSTONE NO PICKING UP OF PASSENGERS ON THE ROUTE TO PORT SHEPSTONE.

#### 12.8 KZPRERC2808398 - PORT SHEPSTONE TO KOSTAD (NEW)

FORMARD:
FROM APPROVED TAXI RANK PORT SHEPSTONE INTO RYDER STREET TURN RIGHT INTO NELSON MANDELA DRIVE PROCEED, TURN RIGHT N2 NO
PICK UP ON N2, PROCEED AND TURN INTO R56 PROCEED AND JOIN KOKSTAD MAIN ROAD RIGHT INTO HOPE STREET, PROCEED TURN RIGHT INTO
APPROVED TAXI RANK KOKSTAD AND OFF-LOAD PASSENGERS.

FROM APPROVED TAXI RANK KOKSTAD LEFT INTO HOPE STREET LEFT INTO MAIN ROAD JOIN R56 NO PICK UP ON THE ROAD TURN LEFT INTO N2, PROCEED PASS MURCHISON, BHOBHOYI, MARBURG TURN LEFT INTO NELSON MANDELA DRIVE, TURN LEFT INTO RYDER STREET AND INTO APPROVED TAXI RANK PORT SHEPSTONE AND OFF-LOAD PASSENGERS.



LGKZNG43-2023-JAN

**REGION: ALL** 

Application Number: APP0149096

3) Applicant: NA SIKOSANA

ID NO. 8402115262081

Association: ZAMOKUHLE TAXI ASSOCIATION (PORT SHEPS)

**Existing Licence Holder:** NOT APPLICABLE **ID NO.** NOT APPLICABLE 5)

Type of application: NEW OPERATING LICENCE 7)

Vehicle Type: MINIBUS 9)

Region: UGU-OGWINI 11)

Gazette Number: LGKZNG43-2023-JAN 2)

4) Applicant Address:

> NYATHI ROAD UMLAZI **DURBAN** 4031

**Existing Licence Holder Address:** NOT APPLICABLE 6)

**Operating Licence Number: NOTAVAILABLE** 8)

1 X 15 (SEATED) + 0 (STANDING) 10)

KZPRERC2808006 - PORT SHEPSTONE TO DURBAN FORWARD ROUTE: 12.1

FORWARD ROUTE:
FROM APPROVED TAXI RANK PORT SHEPSTONE PROCEED ALONG RYDER STREET TURN LEFT INTO DENIS SHEPSTONE STREET AND TURN RIGHT
INTO REYNOLDS STREET PROCCED AND TURN LEFT INTO CONNER STREET, PROCEED AND TURN RIGHT INTO AIKEN STREET JOIN R102 NORTH,
PROCEED ALONG R102 AFTER MHLUNGWA BRIDGE TURN RIGHT TO JOIN N2, PROCEED ALONG AND PASS SCOTTBURGH, PASS UMKOMAAS, PASS
AMANZIMTOTI AND TURN LEFT INTO M4, PROCEED ALONG N2 AND TURN LEFT INTO M4 OR TURN LEFT INTO JOINER ROAD, PROCEED AND OFF-LOAD
AT ISIPINGO, REUNION, MEGA CITY, WEMA AND PROCEED ALONG ANY TURN RIGHT INTO HIMALAYA ROAD AND TURN LEFT JOIN M4 PROCEED
ALONG M4 AND CROSS SMITH (ANTON LEMBEDE STREET), CROSS WEST STREET (DR PIXLEY KASEME) AND JOIN BROOK STREET, PROCEED TO
BANK 61A ON BROOK STREET OFF-LOAD PASSENGERS.

RANK 61A ON BHOOK STREET OFF-LOAD PASSENGERS.

RETURN ROUTE:
FROM APPROVED TAXI RANK 61A BROOK STREET PROCEED AND JOIN WEST STREET (DR PIXLEY KASEME) AND PROCEED TURN RIGHT INTO BROAD STREET AND TURN RIGHT INTO SMITH STREET (ANTON LEMBEDE) PROCEED TURN LEFT TO M4 SOUTH PROCEED AND JOIN N2 SOUTH, PROCEED ALONG N2 PASS UMTHWALUME, PROCEED TURN LEFT INTO R102, PROCEED PASS HIBBERDENE PROCEED ALONG R102 TURN RIGHT INTO AIKEN STREET TURN CONNOR STREET AND TURN RIGHT INTO RYDER

TO THE TOTAL TO THE ROAD REFORE DESTINATION. STREET, PROCEED TO APPROVED TAXI RANK PORT SHEPSTONE. NO PICK-UPS ON THE ROAD BEFORE DESTINATION.

12.2 KZPRERC2808055 - PORT SHEPSTONE TO UMTATA

FORWARD ROUTE:

FROM PORT SHEPSTONE TAXI RANK TURN RIGHT INTO MANDELA DRIVE, PROCEED AND TURN RIGHT INTO N2, PROCEED ALONG PASS IZINGOLWENI, HARDING, LEFT INTO N2 PASS KOKSTAD, PASS MT AYLIFF, QUMBU, TSOLO, MT FRERE PROCEED TO UMTATA INTO MADEIRA STREET RIGHT INTO UMTATA TAXI RANK. RETURN:

HELIDHN:
FROM APPROVED TAXI RANK IN UMTATA TURN LEFT INTO MADEIRA STREET TURN RIGHT INTO N2 PROCEED ALONG N2 PASS MOUNT FRERE,
TSOLO, QUMBU, MT AYLIFF, KOKSTAD, HARDING, IZINGOLWENI, MURCHISTON, BOBOYI AND PROCEED, TURN LETT INTO MANDELA DRIVE, PROCEED
AND TURN LEFT INTO RYDER STREET INTO APPROVED TAXI RANK IN PORT SHEPSTONE AND OFF-LOAD.

12.3 KZPRERC2808104 - PORT SHEPSTONE TO JOHANNESBURG

FORWARD ROUTE:

FORM APPROVED TAXI RANK IN PORT SHEPSTONE PROCEED ALONG RYDER STREET TURN LEFT INTO DENIS SHEPSTON STREET AND TURN RIGHT INTO REYNOLDS STREET, TURN LEFT INTO CONNOR STREET TURN RIGHT INTO AIKEN STREET, TURN LEFT INTO R102 PROCEED AND TURN RIGHT INTO N2 PROCEED AND TURN LEFT INTO R603, PROCEED AND TURN RIGHT INTO N3, PROCEED PASS MONTROSE GARAGE, PROCEED PASS VOSLOORUS, PROCEED INTO HARROW ROAD, ANDERSON STREET TO WANDERERS STREET INTO TAXI RANK IN JOHANNESBURG.

FROM APPROVED TAXI RANK IN WANDERERS STREET TAXI RANK IN JOHANNESBURG PROCEED TO N3. PROCEED TO PIETERMARITZBURG ALONG THOM AFFROVED TAX HANK IN WINDERERS STREET HAX HANK IN JOHANNESSENG FROCEED TO FIETENMANT LEGISLAND THE NEW THIRD RIGHT INTO RECORD ALONG AND TURN LEFT INTO RICE TO A SERIEBERDENE, PROCEED TURN RIGHT INTO AIKEN STREET TURN LEFT INTO CONNOR STREET RIGHT INTO REYNOLDS STREET LEFT INTO DENIS SHEPSTONE STREET RIGHT INTO RYDER STREET PROCEED TO APPROVED TAXI RANK IN PORT SHEPSTONE AND OFF-LOAD.

12.4 KZPRERC2808153 - PORT SHEPSTONE TO UMZINTO

FORWARD ROUTE:

FROM APPROVED TAXI RANK IN PORT SHEPSTONE PROCEED ALONG RYDER STREET TURN LEFT INTO DENIS SHEPSTONE STREET, PROCEED AND TURN RIGHT INTO WOOLY STREET AND TURN LEFT INTO CONNOR STREET AND TURN RIGHT INTO AIKEN STREET, PROCEED TURN LEFT INTO R102, PROCEED AND TURN RIGHT INTO N2 NORTH PROCEED AND TURN LEFT ISEZELA ROAD, PROCEED ALONG, PASS EMALANGENI, PROCEED STRAIGHT TURN RIGHT INTO APPROVED TAXI RANK AT UMZINTO.

HELUMIN:
FROM APPROVED TAXI RANK INTO UMZINTO TURN LEFT INTO UMZINTO MAIN ROAD, PROCEED ALONG INTO SEZELA ROAD, TURN RIGHT INTO N2
SOUTH PROCEED AND PASS EFAFA, MTHWALUME, HIBBERDENE, PROCEED ALONG R102 TURN RIGHT INTO AIKEN STREET AND TURN LEFT INTO
CONNOR STREET AND TURN RIGHT INTO WOOLY STREET AND LEFT INTO DENIS SHEPSTONE STREET TURN RIGHT INTO RYDER STREET STRAIGHT
INTO APPROVED TAXI RANK IN PORT SHEPSTONE AND OFF-LOAD.

12.5 KZPRERC2808202 - PORT SHEPSTONE TO LUSIKISIKI (NEW)

FORWARD: FROM APPROVED TAXI RANK PORT SHEPSTONE ALONG RYDER STREET TURN RIGHT INTO NELSON MANDELA DRIVE, PROCEED TURN LEFT INTO QUALITY STREET, PROCEED TURN RIGHT INTO OSCAR NERO STREET TOWN RIGHT INTO NELSON MANDELA DRIVE, PROCEED TURN RIGHT INTO OSCAR NERO STREET AND TURN LEFT N2, PROCEED ALONG R61 NO PICK UP ON THE ROAD, PASS AT BHUKUZINI PROCEED AND APSS AT NHLEZI, FLAGSTAFF, PLANGWENI, NKONZO, MAGWAMBU, PHAMATHOU, THANDATHO, SAINT ELIZABETH HOSPITAL PROCEED, TURN LEFT INTO APPROVED TAXI RANK LUSIKISIKI.

HOSPITAL PROCEED, TURN LEFT INTO APPROVED TAXI HAIN LUGINGINI.

RETURN:

FROM APPROVED TAXI RANK LUSIKISIKI TURN LEFT INTO R61 NO PICK UP ON THE ROAD, PROCEED ALONG R61 NO PICK UP AT FLAGSTAFF, BIZANA, PROCEED AND PASS AT REBOUDT, LUKHOLO, PELEPELE, SEAVIEW, PORT EDWARD, TONGASI, SOUTH BROOM TURN RIGHT INTO ALFODAVE TURN LEFT INTO RE20, PASS MARGATE, PASS SHELLY BEACH TURN LEFT INTO R103 IZOTSHA ROAD TURN RIGHT INTO R61 PROCEED AND TURN LEFT INTO NO RE20, PROCEED, TURN RIGHT INTO OSCAR NERO STREET TURN LEFT INTO QUALITY STREET, TURN RIGHT INTO NELSON MANDELA DRIVE, PROCEED AND TURN LEFT INTO RYDER STREET INTO APPROVED TAXI RANK PORT SHEPSTONE AND OFF-LOAD. CONDITION: THERE IS NO PICK UP IN MARGATE ON ROUTE FROM LUSIKISIKI

12.6 KZPRERC2808251 - PORT SHEPSTONE TO BIZANA (NEW)

FORMARID:
FROM APPROVED TAXI RANK PORT SHEPSTONE INTO RYDER STREET TURN RIGHT INTO NELSON MANDELA DRIVE, PROCEED TURN LEFT INTO
QUALITY STREET AND RIGHT INTO NELSON MANDELA DRIVE, PROCEED TURN LEFT INTO QUALITY STREET AND RIGHT INTO OSCAR NERO STREET,
TURN LEFT INTO N2, PROCEED AND TURN RIGHT INTO R61 NO PICK UP OF PASSENGERS ON THE ROUTE, PROCEED ALONG R61 PASS SEA VIEW,
REDOUBT, PELEPELE, PROCEED ALONG R61 AND LEFT INTO APPROVED TAXI RANK IN BIZANA AND OFF-LOAD. RETURN:

NELION.

FROM APPROVED TAXI RANK BIZANA INTO R61 PROCEED ALONG R61 NO PICKING UP PASSENGERS BEFORE REACHING PORT SHEPSTONE TAXI
RANK LEFT INTO N2 PROCEED TURN RIGHT INTO OSCAR NERO STREET AND TURN LEFT INTO QUALITY STREET, PROCEED TURN RIGHT INTO
NELSON MANDELA DRIVE AND TURN LEFT INTO RYDER STREET AND INTO APPROVED TAXI RANK PORT SHEPSTONE AND OFF-LOAD.



**GAZETTE** LGKZNG43-2023-JAN

**REGION: ALL** 

12.7 KZPRERC2808349 - PORT SHEPSTONE TO UMZIMKHULU (NEW)

FROM APPROVED TAXI RANK PORT SHEPSTONE INTO RYDER STREET TURN RIGHT INTO NELSON MANDELA DRIVE, PROCEED TURN RIGHT INTO N2 AND PROCEED ALONG, NO PICKING UP PASSENGERS, TURN RIGHT INTO R56, PROCEED AND PASS AT MBIZWENI HOSPITAL, PASS AT RIETVLEI PROCEED TO APPROVED TAXI RANK UMZIMKHULU AND OFF-LOAD PASSENGERS.

FROM APPROVED TAXI RANK UMZIMKHULU TURN INTO R56 PROCEED ALONG R56 TURN LEFT INTO N2, PROCEED PASS HARDING, PROCEED PASS IZINGOLWENI, MURCHISON, BHOBHOYI, MARBURG, PROCEED AND TURN LEFT INTO NELSON MANDELA DRIVE TURN LEFT INTO RYDER STREET AND INTO APPROVED TAXI RANK PORT SHEPSTONE NO PICKING UP OF PASSENGERS ON THE ROUTE TO PORT SHEPSTONE.

KZPRERC2808398 - PORT SHEPSTONE TO KOSTAD (NEW) FORWARD:

FROM APPROVED TAXI RANK PORT SHEPSTONE INTO RYDER STREET TURN RIGHT INTO NELSON MANDELA DRIVE PROCEED, TURN RIGHT N2 NO PICK UP ON N2, PROCEED AND TURN INTO R56 PROCEED AND JOIN KOKSTAD MAIN ROAD RIGHT INTO HOPE STREET, PROCEED TURN RIGHT INTO APPROVED TAXI RANK KOKSTAD AND OFF-LOAD PASSENGERS.

NETOWN.

RECOMN.

REC

12.5



## **GAZETTE**

LGKZNG43-2023-JAN

**REGION: ALL** 

1)	Application Number: APP0149101	2)	Gazette Number: LGKZNG43-2023-JAN
3)	Applicant: S MNTUNGWA ID NO. 8505165737081 Association: TUGELA FERRY TAXI ASSOCIATION	4)	Applicant Address: ESIDAKENI AREA TUGELA FERRY 3010
5)	Existing Licence Holder: NOT APPLICABLE ID NO. NOT APPLICABLE	6)	Existing Licence Holder Address: NOT APPLICABLE
7)	Type of application: NEW OPERATING LICENCE	8)	Operating Licence Number: NOTAVAILABLE
9)	Vehicle Type: MINIBUS	10)	1 X 15 (SEATED) + 0 (STANDING)
11)	Region: UMZINYATHI		
12.1	196RCN8500T620 - FROM TUGELA FERRY TAXI RANK, TURN LEFT WITH R33 MBANGWENI, OPHATE, OPHATE, THEN TURN LEFT WITH P73 TO R74, THEN WITH RETIEF, TURN LEFT WITH BELL STREET, TURN RIGHT WITH VOORTRE WITH PASSENGERS USING THE SAME ROUTE.	TURN RI	IGHT WITH R74 STRAIGHT TO RETIEF STREET, THEN TURN LEFT
12.2	196RCN8500T636 - FROM TUGELA FERRY TAXI RANK TURN LEFT INTO R33, STATION, CARRY ON WITH R33 TO WILSON STREET TILL SECOND ROBOTS, TURN LEFT TO DUNDEE TAXI RANK, DROP OFF AND PICK UP AND RETURN I	TURN L	EFT INTO WILSON STREET, TURN WITH VICTORIA STREET, THEN
12.3	196RCN8500T644 - FROM TUGELA FERRY TAXI RANK TURN LEFT INTO R33, PASS MANDLENI, PICK UP AND DROP PASS KWAPARAFFINI STRAIGHT TO N		
12.4	196RCN8500T660 - FROM TUGELA FERRY TAXI RANK TURN RIGHT INTO R33 TURN LEFT WITH P281, PASS GUNJANA PICK AND DROP AT MILWENI AREA ROUTE		

2202DH2202DH00052781 - TUGELA FERRY TO POMEROY FROM APPROVED TAXI RANK IN TUGELA FERRY INTO R33 AND PROCEED TO POMEROY TAXI RANK, RETURN ALONG THE SAME ROUTE.

2)

4)

6)



## **GAZETTE**

LGKZNG43-2023-JAN

**REGION: ALL** 

Gazette Number: LGKZNG43-2023-JAN

Existing Licence Holder Address: NOT APPLICABLE

1	١ Δ	pplication	Number:	APP01	49105

Applicant: SE MVUNE 3)

ID NO. 5606245781082 Association: AMANZIMTOTI TAXI OWNERS ASSOCIATION

**Existing Licence Holder:** NOT APPLICABLE **ID NO.** NOT APPLICABLE 5)

Type of application: NEW OPERATING LICENCE 7)

Vehicle Type: MIDIBUS 9) Region: NINGIZMU 1

11) 12.1

Operating Licence Number: LGKZN1103000632 8) 1 X 22 (SEATED) + 0 (STANDING) 10)

**Applicant Address:** 

30 WANDA CELE ROAD AMANZIMTOTI

2206QO2206QO00054589 - AMANZIMTOTI TO MATASHINI FROM APPROVED TAXI RANK IN AMANZIMTOTI INTO KINGSWAY ROAD , INTO ROCKVIEW ROAD, INTO SEADOONE KINGSWAY, INTO D1058, PASS BHEKULUWANDLE SCHOOL, INTO ZAMA ROAD, INTO D1058 BHEKULWANDLE TO AN APPROVED TAXI RANK IN MATASHINI.

2206QO2206QO00054588 - AMAZIMTOTI TO KWAHLONGWA FROM AMANZIMTOTI TAXI RANK, INTO FYNN ROAD PASS UMDONI STORE, INTO NZAMA ROAD, PASS MTHIYANE, INTO M37 AND PROCEED TO KWAHLONGWA TAXI RANK AND RETURN. 12.2



LGKZNG43-2023-JAN

1)	Application Number: APP0149107	2)	Gazette Number: LGKZNG43-2023-JAN			
3)	•••		4) Applicant Address: PO BOX 34 TUGELA FERRY			
5)	Existing Licence Holder: NOT APPLICABLE ID NO. NOT APPLICABLE	6)	3010 Existing Licence Holder Address: NOT APPLICABLE			
7)	Type of application: NEW OPERATING LICENCE	8)	Operating Licence Number: NOTAVAILABLE			
9)	Vehicle Type: MINIBUS	10)	1 X 15 (SEATED) + 0 (STANDING)			
11)	Region: UMZINYATHI					
12.1	196RCN8500T620 - FROM TUGELA FERRY TAXI RANK, TURN LEFT WITH R33 TO KWA-KOPI, THEN KWAKOPI TURN RIGHT WITH P128 PASS MBANGWENI, OPHATE, OPHATE, THEN TURN LEFT WITH P73 TO R74, THEN TURN RIGHT WITH R74 STRAIGHT TO RETIEF STREET, THEN TURN LEFT WITH RETIEF, TURN LEFT WITH BELL STREET, TURN RIGHT WITH VOORTREKKER STREET TO WEENEN TAXI RANK DROP OFF AND RETURN BACK WITH PASSENGERS USING THE SAME ROUTE.					
12.2	196RCN8500T644 - FROM TUGELA FERRY TAXI RANK TURN LEFT INTO R33, FOLLOW R33, TURN RIGHT INTO P1272 PASS SIVIVANENI PICK AND DROP, PASS MANDLENI, PICK UP AND DROP PASS KWAPARAFFINI STRAIGHT TO MANDLENI DROP OFF AND PICK UP AND RETURN USING THE SAME ROUTE					
12.3	196RCN8500T660 - FROM TUGELA FERRY TAXI RANK TURN RIGHT INTO R33 PASS HOSPITAL, PASS NGIDI PICK UP AND DROP OFF PASS CWAKA THEN TURN LEFT WITH P281, PASS GUNJANA PICK AND DROP AT MILWENI AREA OR MZWENI AND RETURN WITH THE PASSENGERS USING THE SAME ROUTE					
12.4	2202C722068T10052777 - TUGELA FERRY TO PIETERMARITZBURG FROM APPROVED TAXI RANK IN TUGELA FERRY INTO R33 PASS GREYTOWN, PASS NEW HANOVER INTO OLD GREYTOWN ROAD INTO PIETERMARITZBURG TAXI RANK, RETURN ALONG FORWARD ROUTE IN REVERSE.					
12.5	2202DH1205GJ10052783 - TUGELA FERRY TO JOHANNESBURG: FROM APPROVED RANK IN TUGELA FERRY PASS POMEROY, DUNDEE PASS NEW CASTLE PASS VOLKSRUST, STANDERTON PASS BALFOUR INTO HEIDELBURG INTO N3 PROCEED TO JOHANNESBURG TAXI RANK OFFLOAD, LOAD AND RETURN ALONG THE FORWARD ROUTE IN RESERVE.					
12.6	2202DH2202DH00052781 - TUGELA FERRY TO POMEROY FROM APPROVED TAXI RANK IN TUGELA FERRY INTO R33 AND PROCEED TO POMEROY TAXI RANK, RETURN ALONG THE SAME ROUTE.					
12.7	2202DH2206LS10052782 - TUGELA FERRY TO DURBAN FROM APPROVED TAXI RANK IN TUGELA FERRY INTO R33 PASS GREYTOWN PASS NEW HANOVER INTO OLD GREYTOWN ROAD INTO N3 DROP OFF PASSENGERS ONLY AT PINETOWN M13, BACK INTO N3 INTO ALICE STREET DROP AND LOAD PASSENGERS, RETURN ALONG THE FORWARD ROUTE IN RESERVE.					
12.8	KZPRERC2712260 - FROM TUGELA FERRY TAXI RANK TURN LEFT INTO R33 TO KWA-KOPI TURN RIGHT INTO P368 PASS MBANGWENI AREA, PASS OPHATHE AREA THEN TURN LEFT INT R74 PASS MHLUMBA, PASS BUSANI, PASS KWA-NHLIWE TURN INTO REIEF STRAIGHT TO WEENEN THEN TURN LEFT INTO BELL STREET AND TURN LEFT INTO VALLEY STREET, TURN RIGHT INTO TAXI RANK AND RETURN ALONG THE SAME ROUTE.					
12.9	KZPRERC2712750 - FROM TUGELA FERRY TAXI TURN RIGHT INTO R33 PASS TO POMEROY, PASS POMEROY VIA R33 TO HELI R33 TO WILSON STREET R68, TURN LEFT INTO SMITH STREET PROCEED TO DUNDEE TAXI RANK.					
	OFFLOAD AND LOAD AND RETURN ALONG THE SAME ROUTE.					

2)



GAZETTE

LGKZNG43-2023-JAN

**REGION: ALL** 

Application Number: APP0149110

3) Applicant: VM SHANGE ID NO. 7803215588088

Association: MIDLLOVO TAXI ASSOCIATION

Existing Licence Holder: MP SHANGE 5)

ID NO. 5905075435086

Type of application: NORMAL TRANSFER 7)

Vehicle Type: MINIBUS 9) Region: NINGIZMU 1

11)

4) Applicant Address:

INHLAZUKA LOCATION MAROMINI AREA

**Existing Licence Holder Address:** 6)

Z357 KȟONTO CLOSE LIMI AZI TOWNSHIP **KWA-ZULU NATAL** 

Operating Licence Number: LGKZN1103000086 8)

Gazette Number: LGKZNG43-2023-JAN

1 X 15 (SEATED) + 15 (STANDING) 10)

12.1

2209WC2209WC00050589 - NHLAZUKA TO ISIPINGO
THE STARTING POINT AT KWAMAKHONTO SUPERMARKET ON THE ROAD D1035 CONTINUE AND PASS THE ROAD L1116 ON THE LEFT HAND SIDE PASS MBUTHISWENI CLINIC ON THE RIGHT HAND SIDE CONTINUE AND PASS M.P.C.C ROAD D1036 TURN LEFT WITH THIS ROAD PASS NGUBANE STORE RETURN BACK TO D1035 CONTINUE UNTIL YOU REACH D2169 TURN RIGHT WITH THIS ROAD ON YOUR RIGHT HAND SIDE STRAIGHT TO L818 TURN RIGHT AND TURN ON THE RING BACK TO D1035 AND CONTINUE, PASS ST BURNAD MISSION ON THE HAND SIDE UNTIL YOU REACH THE ROAD D1034 ON THE LEFT TURN ON THIS ROAD STRAIGHT TO NKUMANE HIGH SCHOOL AND RETURN BACK TO D1035 STRAIGHT TO T JUNCTION TURN ON THE LEFT ROAD GOING TO RICHMOND TURN RIGHT TAKE THE ROAD D733 STRAIGHT TO T - JUNCTION AGAIN. GO STRAIGHT UNTIL YOU MEET D2169 AND TURN BACK TO THE T - JUNCTION TO ANOTHER T JUNCTION ON THE LEFT THERE IS ROAD GOING TO ROSEBANK AND RICHMOND TAKE RIGHT STRAIGHT TO MID ILLOVO PASS ESMONT ROAD ON THE RIGHT HAND SIDE PASS THE RIVER (MSUNDUZI RIVER) GOING STRAIGHT THERE IS A ROAD ON YOUR LEFT STON ROAD PASS D148 WHICH IS GOING STRAIGHT WITH ESTON ROAD UNTIL YOU WILL FIND TANBURG ROAD WHICH IS R624 ROUN WILL FIND TANBURG ROAD WHICH IS R603 AND D175 WHICH IS ON YOUR LEFT AND PASS GUNTREE STORE WHICH IS ROAD FROAD PASS D148 WHICH IS GOING STRAIGHT WITH ESTON ROAD UNTIL YOU RIGHT HAND SIDE GO DOWN WITH TANGSBURG ROAD WILL FIND D545 WHICH IS GOING WITH KINGSBURG ROAD AND D175 WHICH IS ON YOUR RIGHT IF YOU ARE GOING WITH KINGSBURG ROAD AND PASS EZIMWINI AT YOUR RIGHT AND PASS GUNTREE STORE WHICH IS ROAD FROAD PASS D148 WHICH IS GOING TO EMAKHOLWENI AND TURN RIGHT AND PASS L633 AT YOUR RIGHT AND ENSE PASS THAN PASS P740 AT YOUR RIGHT AND PASS P111LA H.P. SCHOOL AND PASS D2174 WHICH IS AT YOUR RIGHT AND PASS L633 AT YOUR RIGHT AND ENTER WE TAKE NEW LOADS AT UMBUMBULU COURT AND WE PASS UMBUMBULU POLICE STATION PASS SIBUSISWE HIGH SCHOOL AND PASS P740 AT YOUR RIGHT AND PASS POLICE STATION WHICH IS AT YOUR RIGHT AND PASS P603 AND TAKE LEFT M35 WHICH IS GOING TO ISIPINGO AND RETURN



LGKZNG43-2023-JAN

**REGION: ALL** 

Application Number: APP0149113

3) Applicant: EM SHANGE

ID NO. 8406106373088

Association: MIDLLOVO TAXI ASSOCIATION

Existing Licence Holder: MP SHANGE ID NO. 5905075435086 5)

Gazette Number: LGKZNG43-2023-JAN 2)

4) Applicant Address: INHLAZUKA LOCATION 3780

**Existing Licence Holder Address:** 6) Z357 KHONTO CLOSE UMLAZI TOWNSHIP

**KWA-ZULU NATAL** 

8) Operating Licence Number: LGKZN1103000423

1 X 14 (SEATED) + 0 (STANDING) 10)

Type of application: NORMAL TRANSFER

Vehicle Type: MINIBUS Region: NINGIZMU 1 11)

12.1

2209WC2209WC00050590 - KWAMKHONTO TO ISIPINGO STARTING POINT AT KWAMKHONTO SUPERMARKET AND TURN RIGHT TO UMKHOMAZI ROAD WHICH IS L674 AND TURN RIGHT TO L675 WHICH IS GOING TO EMATSHOLWANE HIGH SCHOOL TURN BACK TO THE ROAD L674 CONTINUE AND PASS YISE HIGH SCHOOL IN THAT ROAD CONTINUE UNTIL GOING TO EMATSHOLWANE HIGH SCHOOL TURN BACK TO THE ROAD L674 CONTINUE AND PASS YISE HIGH SCHOOL IN THAT ROAD CONTINUE UNTIL YOU REACH EMATSHOLWANE AND PASS KWAMPOFANA HIGH PRIMARY UNTIL YOU REACH D1066 TURN WITH IT ON THE RING BACK AND JOIN THE ROAD D1143 TURN LEFT AND REACH THE ROAD D158 PASS IT AND CROSS ULLOVU RIVER GOING STRAIGHT AND CONTINUE YOU WILL FIND JABULA SUPERMARKET ON YOUR LEFT TURN LEFT BEFORE YOU REACH THE T- JUNCTION TAKE ESTON ROAD AND PASS MID ILLOVO WHERE WE MEET. PASS ESTMONT ROAD ON THE RIGHT HAND SIDE PASS CALTEX GARAGE ON THE RIGHT ON YOUR LEFT THERE IS MID ILLOVO POLICE STATION OPPOSITE POLICE STATION THERE IS A SPAR SUPERMARKET PASS THE RIVER (MSUNDUZ! RIVER) GOING STRAIGHT THERE IS ROAD ON YOUR LEFT ESTON ROAD PASS D148 WHICH IS GOING STRAIGHT WITH ESTON ROAD UNTIL YOU REACH RICHMOND ROAD WHICH IS R624 (R56) TAKE RIGHT WHICH IS R624 YOU WILL FIND TANGBURGH ROAD WHICH IS R603 AND PASS D175 WHICH IS ON YOUR LEFT AND PASS GUNTREE STORE WHICH IS ON YOUR RIGHT IF YOU ARE GOING WITH KINGSBURG ROAD AND PASS EZIMWINI AT YOUR RIGHT SIDE GO DOWN WITH TANGSBURG ROAD YOU WILL FIND D545 WHICH IS GOING TO EMAKHOLWENI AND TURN AT THE RING AND JOIN KINGSBURG ROAD AND PASS D2174 WHICH IS AT YOUR RIGHT AND PASS ED175 WHICH IS AND PASS LO2174 WHICH IS AT YOUR RIGHT AND PASS ESTENDED AND PASS P740 AT YOUR RIGHT AND PASS D383 WHICH TURNS AT YOUR RIGHT AND PASS D383 WHICH TURNS AT YOUR RIGHT AND PASS D385 ENSIMBINI LOCATION WHICH IS AT YOUR RIGHT AND PASS ESTAID TAKE LEFT M35 WHICH IS AT YOUR RIGHT. AND PASS ESTAID AND PASS ESTAID NO WHICH IS AT YOUR RIGHT. AND PASS ESTAID AND PASS ESTAID NO WHICH IS AT YOUR RIGHT. AND PASS ESTAID TAKE LEFT AND PASS ESTAID NO WHICH IS AT YOUR RIGHT. AND PASS ESTAID AND PASS ESTAID NO WHICH IS AT YOUR RIGHT. AND PASS ESTAID AND PASS ESTAID NO WHICH IS AT YOUR RIGHT. AND PASS ESTAID NAD PASS ESTAID NO WHICH IS AT YOUR RIGHT. AND PASS ESTAID NAD PASS ENSIMBINI LOCATION AND PASS ENSIMBINI LOCATION WHICH IS AT YOUR RIGHT. AND PASS SHELL GARAGE WHICH IS AT YOUR LEFT AND PASS FOL WITH LEFT WHERE YOU WILL FIND AN APPROVED TAXI RANK AND RETURN.

2209WC2209WC00050591 - MPEKULA TO ISIPINGO FROM MPEKULA TURN ON THE RIGHT HAND SIDE TO MANGWANENI AND WE TURN BACK JOIN THE ROAD D1143 WHICH IS GOING TO NGILANYONI PROM MPEKULA TURN ON THE RIGHT HAND SIDE TO MANGWANENI AND WE TURN BACK JOIN THE ROAD D1143 WHICH IS GOING TO NGILANYONI AND RETURN AND PASS UMBO CLINIC ON YOUR LEFT HAND SIDE AND NGILANYONI H.P. SCHOOL AND CONTINUE YOU WILL. FIND EMANGWANENI AND RETURN AND PASS UMBO CLINIC ON YOUR LEFT HAND SIDE AND NGILANYONI H.P. SCHOOL AND CONTINUE YOU WILL. FIND EMANGWANENI AND EMPEKULA AND RETURN WITH D1143 UNTIL YOU REACH D1065 ENTER WITH D1065 IT COMES TO EMAHLAVINI AND TURN AT THE KWAMAKHONELA STORE AND RETURN AND JOIN D1143 CROSS ILLOVU AND TURN AT 164 ON YOUR RIGHT WHICH IS GOING TO ISIGODI WHERE YOU REACH AN APPROVED TAXI RANK AND RETURN BACK AGAIN AND JOIN D1143 UNTIL WE REACH THE ROAD D158 ON THE LEFT HAND SIDE AND TURN WITH IT WHICH LEADS TO KWAPHUTHAZA AND CROSS ILLOVU RIVER AGAIN UNTIL YOU REACH 1674 AT KWAMKONTO SUPERMARKET RETURN BACK TO D1143 JOIN IT UP TO KWAJABULA SUPERMARKET AND TAKE LEFT STRAIGHT TO MID ILLOVO PASS ESMONT ROAD ON THE RIGHT HAND SUIDE PASS CALTEX GARAGE ON THE RIGHT ON YOUR LEFT THERE IS MID ILLOVO POLICE STATION OPPOSITE POLICE STATION THERE IS SPAR SUPERMARKET PASS THE RIVER (MSUNDUZI RIVER) GOING STRAIGHT WITH ESTON ROAD PASS D148 WHICH IS GOING STRAIGHT WITH ESTON ROAD UNTIL YOU REACH RICHMOND ROAD WHICH IS R624 (R56) TAKE RIGHT WHICH IS R624 YOU WILL FIND TANGBURG WHICH IS R603 AND PASS D175 WHICH IS ON YOUR LEFT AND PASS GUNTREE STORE WHICH IS ON YOUR RIGHT IF YOU ARE GOING WITH KINGSBURG ROAD AND PASS EZIMWINI AT YOUR RIGHT HAND SIDE GO DOWN WITH TANGSBURG YOU WILL FIND D454 WHICH IS GOING TO EMAKHOLWENI AND TURN AT THE RING AND JOIN KINGSBURG ROAD AND CONTINUE AND TAKE D2174 AND PASS EPITILA H.P. SCHOOL AND PASS D2174 WHICH IS AT YOUR RIGHT AND PASS L633 AT YOUR RIGHT AND CONTINUE AND TAKE D2174 AND PASS EPITILA H.P. SCHOOL AND PASS D294 WHICH IS AT YOUR RIGHT AND PASS PASS L633 AT YOUR RIGHT AND ENTER WE TAKE NEW LOADS AT UMBUMBULU COURT AND WE PASS UMBUMBULU POLICE STATION PASS SIBUSISIWE HIGH SCHOOL AND PASS P740 AT YOUR RIGHT AND PASS B983 WHICH TURNS AT YOUR RIGHT AND PASS EP APPROVED TAXI AND RETURN.

12.3

2209WC2209WC00050589 - NHLAZUKA TO ISIPINGO THE STARTING POINT AT KWAMAKHONTO SUPERMARKET ON THE ROAD D1035 CONTINUE AND PASS THE ROAD L1116 ON THE LEFT HAND SIDE THE STARTING POINT AT KWAMAKHONTO SUPERMARKET ON THE ROAD D1035 CONTINUE AND PASS THE ROAD L1116 ON THE LEFT HAND SIDE PASS MBUTHISWENI CLINIC ON THE RIGHT HAND SIDE CONTINUE AND PASS M.P.C.C ROAD D1036 TURN LEFT WITH THIS ROAD PASS NGUBANE STORE RETURN BACK TO D1035 CONTINUE UNTIL YOU REACH D2169 TURN RIGHT WITH THIS ROAD ON YOUR RIGHT HAND SIDE STRAIGHT TO L818 TURN RIGHT AND TURN ON THE RING BACK TO D1035 AND CONTINUE, PASS ST BURNAD MISSION ON THE HAND SIDE UNTIL YOU REACH THE ROAD D1034 ON THE LEFT TURN ON THE RING BACK TO D1035 AND CONTINUE, PASS ST BURNAD MISSION ON THE HAND SIDE UNTIL YOU REACH THE ROAD D1034 ON THE LEFT TURN ON THIS ROAD STRAIGHT TO NKUMANE HIGH SCHOOL AND RETURN BACK TO D1035 STRAIGHT TO T JUNCTION TURN ON THE LEFT TOAD GOING TO RICHMOND TURN RIGHT TAKE THE ROAD D733 STRAIGHT TO T - JUNCTION AGAIN. GO STRAIGHT UNTIL YOU MEET D2169 AND TURN BACK TO THE T- JUNCTION TO ANOTHER T JUNCTION ON THE LEFT THERE IS ROAD GOING TO ROSEBANK AND RICHMOND TAKE RIGHT STRAIGHT TO MID ILLOVO PASS ESMONT ROAD ON THE RIGHT HAND SIDE PASS THE CALTEX GARAGE ON THE RIGHT ON YOUR LEFT THERE IS MID ILLOVO POLICE STATION OPPOSITE THERE IS A SPAR SUPERMARKET PASS THE RIVER (MSUNDUZI RIVER) GOING STRAIGHT THERE IS A ROAD ON YOUR LEFT ESTON ROAD PASS D148 WHICH IS GOING STRAIGHT WITH ESTON ROAD UNTIL YOU REACH RICHMOND ROAD WHICH IS R624 (R56) TAKE RIGHT WHICH IS R624 YOU WILL YOU WILL FIND TANBURG ROAD WHICH IS R603 AND D175 WHICH IS ON YOUR LEFT AND PASS GUNTREE STORE WHICH IS ON YOUR RIGHT HAND SIDE GO DOWN WITH TANGSBURG ROAD YOU WILL FIND D545 WHICH IS GOING TO EMAKHOLWENI AND TURN RIGHT AT THE RING AND JOIN KINGSBURG ROAD AND CONTINUE AND TAKE D2174 AND PASS EPITILA H.P. SCHOOL AND PASS D2174 WHICH IS AT YOUR RIGHT AND PASS L633 AT YOUR RIGHT AND ENSER P740 AT YOUR RIGHT AND PASS P940 AT YOUR RIGHT AND PASS P940 AT YOUR RIGHT AND PASS P940 AT YOUR RIGHT AND PASS P940 AND PASS P940 AT YOUR RIGHT AND PASS P940 AND PASS P940 AND PASS P940 AND PASS P940 AND PASS P940 AND PASS P940 AND PASS P940 AND PASS P940 AN JADWART STREET AND ENTER LEFT IN ALEXANDRA AVENUE ENTER LEFT



LGKZNG43-2023-JAN

**REGION: ALL** 

12.4 2209WC2209WC00050592 - KWADWENGU TO ISIPINGO.

> STARTING POINT AT KWADWENGU PASS DWENGU HIGH SCHOOL ON YOUR RIGHT HAND SIDE CONTINUE AND PASS MID ILLOVO PRIMARY ON YOUR LEFT CONTINUE TO MYALUZA STORE ON YOUR RIGHT YOU WILL FIND A T JUNCTION FROM ISMONT THEN TURN LEFT TO KWAJABULA STORE TO ANOTHER T- JUNCTION THERE IS ROSEBANK AND RICHMOND AND ESTON THEN TURN RIGHT TO ESTON ROAD PASS CALTEX GARAGE ON YOUR RIGHT YOU WILL FIND MID ILLOVO POLICE STATION OPPOSITE OPPOSITE POLICE STATION THERE IS A SPAR SUPERMARKET PASS THE RIVER (MSUNDUZI RIVER) GOING STRAIGHT THERE IS A ROAD ON YOUR LEFT ESTON ROAD PASS D148 WHICH IS GOING STRAIGHT WITH ESTON ROAD UNTIL YOU REACH RICHMOND ROAD WHICH IS R624 (R56) TAKE RIGHT WHICH IS R624 YOU WILL FIND TANGSBURG ROAD WGICH IS R603 AND PASS D175 WHICH IS ON YOUR LEFT AND PASS GUNTREE STORE WHICH IS ON YOUR RIGHT IF YOU ARE GOING WITH KINGSBURG ROAD AND PASS EZIMWINI AT YOUR RIGHT HAND SIDE GO DOWN WITH TANGSBURG YOU WILL FIND D545 WHICH IS GOING TO EMAKHOLWENI AND TURN AT THE RING AND JOIN KINGSBURG ROAD AND CONTINUE AND TAKE D2174 AND PASS EPTILA H.P. SCHOOL AND PASS D2174 WHICH IS AT YOUR RIGHT AND PASS L633 AT YOUR RIGHT AND ENTER WE TAKE NEW LOADS AT UMBUMBULU COURT AND WE PASS UMBUMBULU POLICE STATION PASS D983 WHICH TURNS AT YOUR RIGHT AND PASS D994 WHICH IS AT YOUR RIGHT AND PASS AT YOUR RIGHT AND PASS D983 WHICH TURNS AT YOUR RIGHT AND PASS D994 WHICH IS AT YOUR RIGHT WIND SAT YOUR RIGHT AND PASS D995 WHICH TURNS AT YOUR RIGHT AND PASS SHALL KAZI AND PASS PASS SHELL GARAGE WHICH IS AT YOUR LEFT PASS FOLWENI LOCATION AND PASS SHELL GARAGE WHICH IS AT YOUR LEFT AND ENTER M35 WHICH LEADS TO ISIPINGO RAIL OLD MIAN ROAD AND PASS SWALKAZI AND PASS SHELL GARAGE WHICH IS AT YOUR LEFT WHERE YOU WILL FIND AN APPROVED TAXI RANK AND RETURN IN JADWART STREET AND ENTER IN ALEXANDRA STREET ENTER WITH LEFT WHERE YOU WILL FIND AN APPROVED TAXI RANK AND RETURN. STARTING POINT AT KWADWENGU PASS DWENGU HIGH SCHOOL ON YOUR RIGHT HAND SIDE CONTINUE AND PASS MID ILLOVO PRIMARY ON YOUR AND RETURN

12.5 2209WC2209WC00050593 - FROM KWAMKHONTO ISIPINGO

FROM KWAMKHONTO SUPERMARKET GO DOWN AND PASS FUNUNDU ON THE RIGHT PASS ILLOVU RIVER OR CROSS ILLOVU RIVER CONTINUE TO JOIN D1143 TURN LEFT JABULA STORE ON THE LEFT WHERE YOU WILL FIND AN APPROVED TAXI RANK PASS ESMONT ROAD ON THE RIGHT HAND SIDE PASS THE CALTEX GARAGE ON THE RIGHT ON YOUR LEFT THERE IS MID ILLOVO POLICE STATION OPPOSITE THE POLICE STATION THERE IS A SPAR SUPERMARKET PASS THE RIVER (MSUNDUZI RIVER) GOING STRAIGHT THERE IS A ROAD ON YOUR LEFT ESTON ROAD PASS D148 WHICH IS GOING STRAIGHT WITH ESTON ROAD DAYILLY OU WILL FIND TANGSBURG ROAD WHICH IS R624 (RS6) TAKE RIGHT WHICH IS R624 YOU WILL FIND TANGSBURG ROAD WHICH IS R630 AND PASS D175 WHICH IS ON YOUR LEFT AND PASS GUMTREE STORE WHICH IS ON YOUR RIGHT IF YOU ARE GOING WITH KINGSBURG ROAD AND PASS EZIMWIN AT YOUR RIGHT HAND SIDE GO DOWN WITH TANGSBURG YOU WILL FIND D545 WHICH IS GOING TO EMAKHOLWENI AND TURN AT THE RING AND JOIN KINGSBURG ROAD AND CONTINUE AND TAKE D2174 AND PASS L633 AT YOUR RIGHT AND ENTER WE TAKE NEW LOADS AT UMBUMBULU COURT AND WE PASS UMBUMBULU POLICE STATION PASS SIBUSISIWE HIGH SCHOOL AND PASS D94 WHICH IS AT YOUR RIGHT. WE LEAVE KINGSBURGH R603 AND TAKE MS5 WHICH IS GOING TO ISIPINGO AND RETURN TO UMBUMBULU R603 AND PASS EDILWENI POLICE STATION WHICH IS AT YOUR RIGHT. WE LEAVE KINGSBURGH R603 AND TAKE MS5 WHICH IS GOING TO ISIPINGO AND RETURN TO UMBUMBULU R603 AND PASS EDILWENI POLICE STATION WHICH IS AT YOUR RIGHT AND CONSTITUTE AND PASS SHELL GARAGE WHICH IS AT YOUR LEFT AND ENTER M35 WHICH LEADS TO ISIPINGO RAIL OLD MAIN ROAD AND PASS SWALUKAZI AND PASS SHELL GARAGE WHICH IS AT YOUR LEFT AND ENTER M35 WHICH LEADS TO ISIPINGO RAIL OLD MAIN ROAD AND PASS KWAMAKHUTHA ROAD M35 AND PASS BP GARAGE AND RAILWAY STATION IN JADWART STREET AND ENTER ALEXANDRA STREET ENTER LEFT WHERE YOU WILL FIND AN APPROVED TAXI RANK AND RETURN.

12.6 2209WC2209WC00050594 - ISMONT TO ISIPINGO.

> APPROVED TAXI RANK FROM ISMONT TO ISIPINGO AND RETURN ON THE ROAD D410 FIND NGCONGO STORE ON THE RIGHT ONDINI PRIMARY SCHOOL ON YOUR LEFT ISMONT HIGH ON THE RIGHT CONTINUE TO KWAJABULA ON THE LEFT YOU TO MYALUZE STORE ON YOUR RIGHT YOU WILL FIND A T-JUNCTION FROM ISMONT THEN TURN LEFT INTO KWAJABULA STORE TO ANOTHER T-JUNCTION THERE IS ROSEBANK AND RICHMOND AND ESTON THEN TURN RIGHT TO ESTON ROAD PASS CALTEX GARAGE ON YOUR RIGHT YOU WILL FIND MID ILLOVO POLICE STATION OPPOSITE POLICE STATION THERE IS A SPAR SUPERMARKET PASS THE RIVER (MSUNDUZI RIVER) GOING STRAIGHT THERE IS A ROAD ON YOUR LEFT ESTON ROAD PASS D148 WHICH IS GOING STRAIGHT WITH ESTON ROAD UNTIL YOU REACH RICHMOND ROAD WHICH IS R624 (R56) TAKE RIGHT WHICH IS R624 YOU WILL FIND TANGBURG ROAD WHICH IS R603 AND PASS D175 WHICH IS ON YOUR LEFT AND PASS GUNTREE STORE WHICH IS ON YOUR LIGHT WHICH IS R624 YOU WILL FIND TANGBURG ROAD WHICH IS R603 AND PASS D175 WHICH IS ON YOUR LEFT AND PASS GUNTREE STORE WHICH IS ON YOU RIGHT IF YOU GOING WITH KINGSBURG ROAD AND PASS EZIMWIN AT YOUR RIGHT HAND SIDE GO DOWN WITH TANGSBURG ROAD YOU WILL FIND D545 WHICH IS GOING TO EMAKHOLWENI AND TURN AT THE RING AND JOIN KINGSBURG ROAD AND CONTINUE AND TAKE D2174 AND PASS EPITILA H.P SCHOOL AND PASS D2174 WHICH IS AT YOUR RIGHT AND PASS L633 AT YOUR RIGHT AND ENTER WE TAKE NEW LOAS AT UMBUMBULU COURT AND WE PASS UMBUMBULU POLICE STATION PASS SIBUSISWE HIGH SCHOOL AND PASS P740 AT YOUR RIGHT AND PASS D893 WHICH TURN S AT YOUR RIGHT AND PASS D994 WHICH IS AT YOUR RIGHT. WE LEAVE KINGSBURGH R603 AND TAKE M35 WHICH IS GOING TO ISIPINGO AND RETURN TO UBUMBULU REGS AND PASS FOLWENI POLICE STATION WHICH IS AT YOUR RIGHT. HAD PASS ENSIMBIN LOCATION WHICH IS AT YOUR RIGHT AND CROSS THE RIVER IZIMBOKODO AND PASS MALUKAZI AND PASS SHELL GARAGE WHICH IS AT YOUR RIGHT AND ENTER M35 WHICH IS AT YOUR RIGHT. HAD CROSS THE RIVER IZIMBOKODO AND PASS MALUKAZI AND PASS SHELL GARAGE WHICH IS AT YOUR LEFT AND ENTER M35 WHICH LEADS TO ISIPINGO RAIL OLD MAIN ROAD AND PASS KWAMAKHUTA ROAD M35 AND APPROVED TAXI RANK FROM ISMONT TO ISIPINGO AND RETURN ON THE ROAD D410 FIND NGCONGO STORE ON THE RIGHT ONDINI PRIMARY APPROVED TAXI RANK AND RETURN BACK.

2)

4)



## **GAZETTE**

LGKZNG43-2023-JAN

**REGION: ALL** 

Applicant: BA MSOMI ID NO. 6901235436089 Association: NOT AVAILABLE 3)

**Existing Licence Holder:** NOT APPLICABLE **ID NO.** NOT APPLICABLE 5)

Type of application: NEW OPERATING LICENCE 7)

Vehicle Type: MOTORCAR 9) Region: UGU-OGWINI 11)

Existing Licence Holder Address: NOT APPLICABLE 6)

**Applicant Address:** PO BOX 16 PORT SHEPSTONE

Operating Licence Number: NOTAVAILABLE 8)

Gazette Number: LGKZNG43-2023-JAN

1 X 4 (SEATED) + 0 (STANDING) 10)

KZPRERC2841473 - FROM PORT SHEPSTONE CBD TO POINTS WITHIN THE RADIUS OF 50KM AND RETURN. 12.1

2)

4)



# **GAZETTE**

LGKZNG43-2023-JAN

**REGION: ALL** 

1	Application	Number:	APP0149116
---	-------------	---------	------------

Applicant: ☐ NINA BUSINESS PROJECT SERVICES (PTY) LTD ID NO. 2012/085115/07
Association: NOT AVAILABLE 3)

**Existing Licence Holder:** NOT APPLICABLE **ID NO.** NOT APPLICABLE 5)

Type of application: NEW OPERATING LICENCE 7)

Vehicle Type: MOTORCAR 9) Region: UGU-OGWINI 11)

Applicant Address: LUCERNE DRIVE NO3 UVONGO

Existing Licence Holder Address: NOT APPLICABLE 6)

Operating Licence Number: NOTAVAILABLE 8)

Gazette Number: LGKZNG43-2023-JAN

1 X 5 (SEATED) + 0 (STANDING) 10)

KZPRERC2841473 - FROM PORT SHEPSTONE CBD TO POINTS WITHIN THE RADIUS OF 50KM AND RETURN. 12.1



LGKZNG43-2023-JAN

**REGION: ALL** 

Application Number: APP0149117

3) Applicant: BK SHANGE

ID NO. 8208235724086 Association: MIDLLOVO TAXI ASSOCIATION

Existing Licence Holder: MP SHANGE ID NO. 5905075435086 5)

Gazette Number: LGKZNG43-2023-JAN 2)

4) Applicant Address: INHLAZUKA LOCATION 3780

**Existing Licence Holder Address:** 6) Z357 KHONTO CLOSE UMLAZI TOWNSHIP

**KWA-ZULU NATAL** 

8) Operating Licence Number: LGKZN1103000422

1 X 15 (SEATED) + 0 (STANDING) 10)

Type of application: NORMAL TRANSFER

Vehicle Type: MINIBUS Region: NINGIZMU 1 11)

12.1

2209WC2209WC00050590 - KWAMKHONTO TO ISIPINGO STARTING POINT AT KWAMKHONTO SUPERMARKET AND TURN RIGHT TO UMKHOMAZI ROAD WHICH IS L674 AND TURN RIGHT TO L675 WHICH IS GOING TO EMATSHOLWANE HIGH SCHOOL TURN BACK TO THE ROAD L674 CONTINUE AND PASS YISE HIGH SCHOOL IN THAT ROAD CONTINUE UNTIL GOING TO EMATSHOLWANE HIGH SCHOOL TURN BACK TO THE ROAD L674 CONTINUE AND PASS YISE HIGH SCHOOL IN THAT ROAD CONTINUE UNTIL YOU REACH EMATSHOLWANE AND PASS KWAMPOFANA HIGH PRIMARY UNTIL YOU REACH D1066 TURN WITH IT ON THE RING BACK AND JOIN THE ROAD D1143 TURN LEFT AND REACH THE ROAD D158 PASS IT AND CROSS ULLOVU RIVER GOING STRAIGHT AND CONTINUE YOU WILL FIND JABULA SUPERMARKET ON YOUR LEFT TURN LEFT BEFORE YOU REACH THE T- JUNCTION TAKE ESTON ROAD AND PASS MID ILLOVO WHERE WE MEET. PASS ESTMONT ROAD ON THE RIGHT HAND SIDE PASS CALTEX GARAGE ON THE RIGHT ON YOUR LEFT THERE IS MID ILLOVO POLICE STATION OPPOSITE POLICE STATION THERE IS A SPAR SUPERMARKET PASS THE RIVER (MSUNDUZ! RIVER) GOING STRAIGHT THERE IS ROAD ON YOUR LEFT ESTON ROAD PASS D148 WHICH IS GOING STRAIGHT WITH ESTON ROAD UNTIL YOU REACH RICHMOND ROAD WHICH IS R624 (R56) TAKE RIGHT WHICH IS R624 YOU WILL FIND TANGBURGH ROAD WHICH IS R603 AND PASS D175 WHICH IS ON YOUR LEFT AND PASS GUNTREE STORE WHICH IS ON YOUR RIGHT IF YOU ARE GOING WITH KINGSBURG ROAD AND PASS EZIMWINI AT YOUR RIGHT SIDE GO DOWN WITH TANGSBURG ROAD YOU WILL FIND D545 WHICH IS GOING TO EMAKHOLWENI AND TURN AT THE RING AND JOIN KINGSBURG ROAD AND PASS D2174 WHICH IS AT YOUR RIGHT AND PASS ED175 WHICH IS AND PASS LO2174 WHICH IS AT YOUR RIGHT AND PASS ESTENDED AND PASS P740 AT YOUR RIGHT AND PASS D383 WHICH TURNS AT YOUR RIGHT AND PASS D383 WHICH TURNS AT YOUR RIGHT AND PASS D385 ENSIMBINI LOCATION WHICH IS AT YOUR RIGHT AND PASS ESTAID TAKE LEFT M35 WHICH IS AT YOUR RIGHT. AND PASS ESTAID AND PASS ESTAID NO WHICH IS AT YOUR RIGHT. AND PASS ESTAID AND PASS ESTAID NO WHICH IS AT YOUR RIGHT. AND PASS ESTAID TAKE LEFT AND PASS ESTAID NO WHICH IS AT YOUR RIGHT. AND PASS ESTAID AND PASS ESTAID NO WHICH IS AT YOUR RIGHT. AND PASS ESTAID AND PASS ESTAID NO WHICH IS AT YOUR RIGHT. AND PASS ESTAID NAD PASS ESTAID NO WHICH IS AT YOUR RIGHT. AND PASS ESTAID NAD PASS ENSIMBINI LOCATION AND PASS ENSIMBINI LOCATION WHICH IS AT YOUR RIGHT. AND PASS SHELL GARAGE WHICH IS AT YOUR LEFT AND PASS FOL WITH LEFT WHERE YOU WILL FIND AN APPROVED TAXI RANK AND RETURN.

2209WC2209WC00050591 - MPEKULA TO ISIPINGO FROM MPEKULA TURN ON THE RIGHT HAND SIDE TO MANGWANENI AND WE TURN BACK JOIN THE ROAD D1143 WHICH IS GOING TO NGILANYONI PROM MPEKULA TURN ON THE RIGHT HAND SIDE TO MANGWANENI AND WE TURN BACK JOIN THE ROAD D1143 WHICH IS GOING TO NGILANYONI AND RETURN AND PASS UMBO CLINIC ON YOUR LEFT HAND SIDE AND NGILANYONI H.P. SCHOOL AND CONTINUE YOU WILL. FIND EMANGWANENI AND RETURN AND PASS UMBO CLINIC ON YOUR LEFT HAND SIDE AND NGILANYONI H.P. SCHOOL AND CONTINUE YOU WILL. FIND EMANGWANENI AND EMPEKULA AND RETURN WITH D1143 UNTIL YOU REACH D1065 ENTER WITH D1065 IT COMES TO EMAHLAVINI AND TURN AT THE KWAMAKHONELA STORE AND RETURN AND JOIN D1143 CROSS ILLOVU AND TURN AT 164 ON YOUR RIGHT WHICH IS GOING TO ISIGODI WHERE YOU REACH AN APPROVED TAXI RANK AND RETURN BACK AGAIN AND JOIN D1143 UNTIL WE REACH THE ROAD D158 ON THE LEFT HAND SIDE AND TURN WITH IT WHICH LEADS TO KWAPHUTHAZA AND CROSS ILLOVU RIVER AGAIN UNTIL YOU REACH 1674 AT KWAMKONTO SUPERMARKET RETURN BACK TO D1143 JOIN IT UP TO KWAJABULA SUPERMARKET AND TAKE LEFT STRAIGHT TO MID ILLOVO PASS ESMONT ROAD ON THE RIGHT HAND SUIDE PASS CALTEX GARAGE ON THE RIGHT ON YOUR LEFT THERE IS MID ILLOVO POLICE STATION OPPOSITE POLICE STATION THERE IS SPAR SUPERMARKET PASS THE RIVER (MSUNDUZI RIVER) GOING STRAIGHT WITH ESTON ROAD PASS D148 WHICH IS GOING STRAIGHT WITH ESTON ROAD UNTIL YOU REACH RICHMOND ROAD WHICH IS R624 (R56) TAKE RIGHT WHICH IS R624 YOU WILL FIND TANGBURG WHICH IS R603 AND PASS D175 WHICH IS ON YOUR LEFT AND PASS GUNTREE STORE WHICH IS ON YOUR RIGHT IF YOU ARE GOING WITH KINGSBURG ROAD AND PASS EZIMWINI AT YOUR RIGHT HAND SIDE GO DOWN WITH TANGSBURG YOU WILL FIND D454 WHICH IS GOING TO EMAKHOLWENI AND TURN AT THE RING AND JOIN KINGSBURG ROAD AND CONTINUE AND TAKE D2174 AND PASS EPITILA H.P. SCHOOL AND PASS D2174 WHICH IS AT YOUR RIGHT AND PASS L633 AT YOUR RIGHT AND CONTINUE AND TAKE D2174 AND PASS EPITILA H.P. SCHOOL AND PASS D294 WHICH IS AT YOUR RIGHT AND PASS PATION PASS INBUSISIWE HIGH SCHOOL AND PASS PATO AT YOUR RIGHT AND PASS PASS WHICH TURNS AT YOUR RIGHT AND PASS EPOLWENI POLICE STATION WHICH IS AT YOUR RIGHT AND PASS POLWENI FOR THE RIVER IZIMBOKODO AND PASS BFOLW APPROVED TAXI AND RETURN.

12.3

2209WC2209WC00050589 - NHLAZUKA TO ISIPINGO THE STARTING POINT AT KWAMAKHONTO SUPERMARKET ON THE ROAD D1035 CONTINUE AND PASS THE ROAD L1116 ON THE LEFT HAND SIDE THE STARTING POINT AT KWAMAKHONTO SUPERMARKET ON THE ROAD D1035 CONTINUE AND PASS THE ROAD L1116 ON THE LEFT HAND SIDE PASS MBUTHISWENI CLINIC ON THE RIGHT HAND SIDE CONTINUE AND PASS M.P.C.C ROAD D1036 TURN LEFT WITH THIS ROAD PASS NGUBANE STORE RETURN BACK TO D1035 CONTINUE UNTIL YOU REACH D2169 TURN RIGHT WITH THIS ROAD ON YOUR RIGHT HAND SIDE STRAIGHT TO L818 TURN RIGHT AND TURN ON THE RING BACK TO D1035 AND CONTINUE, PASS ST BURNAD MISSION ON THE HAND SIDE UNTIL YOU REACH THE ROAD D1034 ON THE LEFT TURN ON THE RING BACK TO D1035 AND CONTINUE, PASS ST BURNAD MISSION ON THE HAND SIDE UNTIL YOU REACH THE ROAD D1034 ON THE LEFT TURN ON THIS ROAD STRAIGHT TO NKUMANE HIGH SCHOOL AND RETURN BACK TO D1035 STRAIGHT TO T JUNCTION TURN ON THE LEFT TOAD GOING TO RICHMOND TURN RIGHT TAKE THE ROAD D733 STRAIGHT TO T - JUNCTION AGAIN. GO STRAIGHT UNTIL YOU MEET D2169 AND TURN BACK TO THE T- JUNCTION TO ANOTHER T JUNCTION ON THE LEFT THERE IS ROAD GOING TO ROSEBANK AND RICHMOND TAKE RIGHT STRAIGHT TO MID ILLOVO PASS ESMONT ROAD ON THE RIGHT HAND SIDE PASS THE CALTEX GARAGE ON THE RIGHT ON YOUR LEFT THERE IS MID ILLOVO POLICE STATION OPPOSITE THERE IS A SPAR SUPERMARKET PASS THE RIVER (MSUNDUZI RIVER) GOING STRAIGHT THERE IS A ROAD ON YOUR LEFT ESTON ROAD PASS D148 WHICH IS GOING STRAIGHT WITH ESTON ROAD UNTIL YOU REACH RICHMOND ROAD WHICH IS R624 (R56) TAKE RIGHT WHICH IS R624 YOU WILL YOU WILL FIND TANBURG ROAD WHICH IS R603 AND D175 WHICH IS ON YOUR LEFT AND PASS GUNTREE STORE WHICH IS ON YOUR RIGHT HAND SIDE GO DOWN WITH TANGSBURG ROAD YOU WILL FIND D545 WHICH IS GOING TO EMAKHOLWENI AND TURN RIGHT AT THE RING AND JOIN KINGSBURG ROAD AND CONTINUE AND TAKE D2174 AND PASS EPITILA H.P. SCHOOL AND PASS D2174 WHICH IS AT YOUR RIGHT AND PASS L633 AT YOUR RIGHT AND ENSER P740 AT YOUR RIGHT AND PASS P940 AT YOUR RIGHT AND PASS P940 AT YOUR RIGHT AND PASS P940 AT YOUR RIGHT AND PASS P940 AND PASS P940 AT YOUR RIGHT AND PASS P940 AND RASS P940 AND PASS P940 AN JADWART STREET AND ENTER LEFT IN ALEXANDRA AVENUE ENTER LEFT



LGKZNG43-2023-JAN

**REGION: ALL** 

12.4 2209WC2209WC00050592 - KWADWENGU TO ISIPINGO.

> STARTING POINT AT KWADWENGU PASS DWENGU HIGH SCHOOL ON YOUR RIGHT HAND SIDE CONTINUE AND PASS MID ILLOVO PRIMARY ON YOUR LEFT CONTINUE TO MYALUZA STORE ON YOUR RIGHT YOU WILL FIND A T JUNCTION FROM ISMONT THEN TURN LEFT TO KWAJABULA STORE TO ANOTHER T- JUNCTION THERE IS ROSEBANK AND RICHMOND AND ESTON THEN TURN RIGHT TO ESTON ROAD PASS CALTEX GARAGE ON YOUR RIGHT YOU WILL FIND MID ILLOVO POLICE STATION OPPOSITE OPPOSITE POLICE STATION THERE IS A SPAR SUPERMARKET PASS THE RIVER (MSUNDUZI RIVER) GOING STRAIGHT THERE IS A ROAD ON YOUR LEFT ESTON ROAD PASS D148 WHICH IS GOING STRAIGHT WITH ESTON ROAD UNTIL YOU REACH RICHMOND ROAD WHICH IS R624 (R56) TAKE RIGHT WHICH IS R624 YOU WILL FIND TANGSBURG ROAD WGICH IS R603 AND PASS D175 WHICH IS ON YOUR LEFT AND PASS GUNTREE STORE WHICH IS ON YOUR RIGHT IF YOU ARE GOING WITH KINGSBURG ROAD AND PASS EZIMWINI AT YOUR RIGHT HAND SIDE GO DOWN WITH TANGSBURG YOU WILL FIND D545 WHICH IS GOING TO EMAKHOLWENI AND TURN AT THE RING AND JOIN KINGSBURG ROAD AND CONTINUE AND TAKE D2174 AND PASS EPTILA H.P. SCHOOL AND PASS D2174 WHICH IS AT YOUR RIGHT AND PASS L633 AT YOUR RIGHT AND ENTER WE TAKE NEW LOADS AT UMBUMBULU COURT AND WE PASS UMBUMBULU POLICE STATION PASS D983 WHICH TURNS AT YOUR RIGHT AND PASS D994 WHICH IS AT YOUR RIGHT AND PASS AT YOUR RIGHT AND PASS D983 WHICH TURNS AT YOUR RIGHT AND PASS D994 WHICH IS AT YOUR RIGHT WIND SAT YOUR RIGHT AND PASS D995 WHICH TURNS AT YOUR RIGHT AND PASS SHALL KAZI AND PASS PASS SHELL GARAGE WHICH IS AT YOUR LEFT PASS FOLWENI LOCATION AND PASS SHELL GARAGE WHICH IS AT YOUR LEFT AND ENTER M35 WHICH LEADS TO ISIPINGO RAIL OLD MIAN ROAD AND PASS SWALKAZI AND PASS SHELL GARAGE WHICH IS AT YOUR LEFT WHERE YOU WILL FIND AN APPROVED TAXI RANK AND RETURN IN JADWART STREET AND ENTER IN ALEXANDRA STREET ENTER WITH LEFT WHERE YOU WILL FIND AN APPROVED TAXI RANK AND RETURN. STARTING POINT AT KWADWENGU PASS DWENGU HIGH SCHOOL ON YOUR RIGHT HAND SIDE CONTINUE AND PASS MID ILLOVO PRIMARY ON YOUR AND RETURN

12.5 2209WC2209WC00050593 - FROM KWAMKHONTO ISIPINGO

FROM KWAMKHONTO SUPERMARKET GO DOWN AND PASS FUNUNDU ON THE RIGHT PASS ILLOVU RIVER OR CROSS ILLOVU RIVER CONTINUE TO JOIN D1143 TURN LEFT JABULA STORE ON THE LEFT WHERE YOU WILL FIND AN APPROVED TAXI RANK PASS ESMONT ROAD ON THE RIGHT HAND SIDE PASS THE CALTEX GARAGE ON THE RIGHT ON YOUR LEFT THERE IS MID ILLOVO POLICE STATION OPPOSITE THE POLICE STATION THERE IS A SPAR SUPERMARKET PASS THE RIVER (MSUNDUZI RIVER) GOING STRAIGHT THERE IS A ROAD ON YOUR LEFT ESTON ROAD PASS D148 WHICH IS GOING STRAIGHT WITH ESTON ROAD DAYILLY OU WILL FIND TANGSBURG ROAD WHICH IS R624 (RS6) TAKE RIGHT WHICH IS R624 YOU WILL FIND TANGSBURG ROAD WHICH IS R630 AND PASS D175 WHICH IS ON YOUR LEFT AND PASS GUMTREE STORE WHICH IS ON YOUR RIGHT IF YOU ARE GOING WITH KINGSBURG ROAD AND PASS EZIMWIN AT YOUR RIGHT HAND SIDE GO DOWN WITH TANGSBURG YOU WILL FIND D545 WHICH IS GOING TO EMAKHOLWENI AND TURN AT THE RING AND JOIN KINGSBURG ROAD AND CONTINUE AND TAKE D2174 AND PASS L633 AT YOUR RIGHT AND ENTER WE TAKE NEW LOADS AT UMBUMBULU COURT AND WE PASS UMBUMBULU POLICE STATION PASS SIBUSISIWE HIGH SCHOOL AND PASS D94 WHICH IS AT YOUR RIGHT. WE LEAVE KINGSBURGH R603 AND TAKE MS5 WHICH IS GOING TO ISIPINGO AND RETURN TO UMBUMBULU R603 AND PASS EDILWENI POLICE STATION WHICH IS AT YOUR RIGHT. WE LEAVE KINGSBURGH R603 AND TAKE MS5 WHICH IS GOING TO ISIPINGO AND RETURN TO UMBUMBULU R603 AND PASS EDILWENI POLICE STATION WHICH IS AT YOUR RIGHT AND CONSTITUTE AND PASS SHELL GARAGE WHICH IS AT YOUR LEFT AND ENTER M35 WHICH LEADS TO ISIPINGO RAIL OLD MAIN ROAD AND PASS SMALUKAZI AND PASS SHELL GARAGE WHICH IS AT YOUR LEFT AND ENTER M35 WHICH LEADS TO ISIPINGO RAIL OLD MAIN ROAD AND PASS KWAMAKHUTHA ROAD M35 AND PASS BP GARAGE AND RAILWAY STATION IN JADWART STREET AND ENTER ALEXANDRA STREET ENTER LEFT WHERE YOU WILL FIND AN APPROVED TAXI RANK AND RETURN.

12.6 2209WC2209WC00050594 - ISMONT TO ISIPINGO.

> APPROVED TAXI RANK FROM ISMONT TO ISIPINGO AND RETURN ON THE ROAD D410 FIND NGCONGO STORE ON THE RIGHT ONDINI PRIMARY SCHOOL ON YOUR LEFT ISMONT HIGH ON THE RIGHT CONTINUE TO KWAJABULA ON THE LEFT YOU TO MYALUZE STORE ON YOUR RIGHT YOU WILL FIND A T-JUNCTION FROM ISMONT THEN TURN LEFT INTO KWAJABULA STORE TO ANOTHER T-JUNCTION THERE IS ROSEBANK AND RICHMOND AND ESTON THEN TURN RIGHT TO ESTON ROAD PASS CALTEX GARAGE ON YOUR RIGHT YOU WILL FIND MID ILLOVO POLICE STATION OPPOSITE POLICE STATION THERE IS A SPAR SUPERMARKET PASS THE RIVER (MSUNDUZI RIVER) GOING STRAIGHT THERE IS A ROAD ON YOUR LEFT ESTON ROAD PASS D148 WHICH IS GOING STRAIGHT WITH ESTON ROAD UNTIL YOU REACH RICHMOND ROAD WHICH IS R624 (R56) TAKE RIGHT WHICH IS R624 YOU WILL FIND TANGBURG ROAD WHICH IS R603 AND PASS D175 WHICH IS ON YOUR LEFT AND PASS GUNTREE STORE WHICH IS ON YOUR RIGHT IF YOU GOING WITH KINGSBURG ROAD AND PASS EZIMWIN AT YOUR RIGHT HAND SIDE GO DOWN WITH TANGSBURG ROAD YOU WILL FIND D545 WHICH IS GOING TO EMAKHOLWENI AND TURN AT THE RING AND JOIN KINGSBURG ROAD AND CONTINUE AND TAKE D2174 AND PASS EPITILA H.P SCHOOL AND PASS D2174 WHICH IS AT YOUR RIGHT AND PASS L633 AT YOUR RIGHT AND ENTER WE TAKE NEW LOAS AT UMBUMBULU COURT AND WE PASS UMBUMBULU POLICE STATION PASS SIBUSIWE HIGH SCHOOL AND PASS P740 AT YOUR RIGHT AND PASS D883 WHICH TURN S AT YOUR RIGHT AND PASS D994 WHICH IS AT YOUR RIGHT. WE LEAVE KINGSBURGH R603 AND TAKE M35 WHICH IS GOING TO ISIPINGO AND RETURN TO UBUMBULU ROBS AND PASS FOLWENI POLICE STATION WHICH IS AT YOUR RIGHT. HOP RASS ENSIMBIN LOCATION WHICH IS AT YOUR RIGHT AND CROSS THE RIVER IZIMBOKODO AND PASS MALUKAZI AND PASS SHELL GARAGE WHICH IS AT YOUR RIGHT AND ENTER WE TAKE ROBS WHICH IS AT YOUR RIGHT AND PASS ENSIMBIN LOCATION WHICH IS AT YOUR RIGHT AND CROSS THE RIVER IZIMBOKODO AND PASS MALUKAZI AND PASS SHELL GARAGE WHICH IS AT YOUR RIGHT AND ENTER M35 WHICH LEADS TO ISIPINGO RAIL OLD MAIN ROAD AND PASS KWAMAKHUTA ROAD M35 AND PASS HELL GARAGE WHICH IS AT YOUR RIGHT AND ENTER M35 WHICH LEADS TO ISIPINGO APPROVED TAXI RANK FROM ISMONT TO ISIPINGO AND RETURN ON THE ROAD D410 FIND NGCONGO STORE ON THE RIGHT ONDINI PRIMARY APPROVED TAXI RANK AND RETURN BACK.



LGKZNG43-2023-JAN

1)	Application Number: APP0149118	2)	Gazette Number: LGKZNG43-2023-JAN
3)	Applicant: GV NTOMBELA ID NO. 6804115581083 Association: MELMOTH TRANSPORT OWNERS ASSOCIATION	4)	Applicant Address: P O BOX 793 MELMOTH
5)	Existing Licence Holder: NOT APPLICABLE ID NO. NOT APPLICABLE	6)	3838  Existing Licence Holder Address:  NOT APPLICABLE
7)	Type of application: NEW OPERATING LICENCE	8)	Operating Licence Number: LGKZN0703000837
9)	Vehicle Type: MINIBUS	10)	1 X 13 (SEATED) + 0 (STANDING)
11)	Region: KING CETSHWAYO	-	
12.1	2100DG2100DG00049025 - MELMOTH TO EMPANGENI FROM MELMOTH TAXI RANK TURN RIGHT TO VICTORIA STREET TURN LEFT TURN BACK ALONG BIYELA STREET, THEN TURN RIGHT TO R34 THEN LEFT MELMOTH TAXI RANK, RETURN ON THE SAME ROUTE.		
12.2	2100DG21005H10049026 - MELMOTH TO ESHOWE FROM MELMOTH TAXI RANK TURN RIGHT TO VICTORIA STREET, TURN LEFT RANK RETURN ON THE SAME ROUTE.	TO R66	S AND PROCEED RIGHT TO OSBORNE ROAD TO ESHOWE TAXI
12.3	2100DG2100LA10049027 - MELMOTH TO ULUNDI /MAHLABATHINI: FROM MELMOTH TAXI RANK TURN TO VICTORIA STREET, AND TURN RIGHT TURN LEFT UDLOKO ROAD FOR DROP OFF AND BACK R66 AND PROCEED A RANK AND RETURN TO MELMOTH TAXI RANK RETURN ON THE SAME ROUTI	ND TUF	
12.4	2100DG21004R10049030 - MELMOTH TO DURBAN FROM MELMOTH TAXI RANK AND TURN RIGHT TO VICTORIA STREET AND TI ARGYLE ROAD AND LEFT TO UMNGENI ROAD TO LEOPOLD STREET AND TU TO ALBERT STREET, AND RIGHT TO UMNGENI ROAD INTO CRABBE STREET SAME ROUTE. RESTRICTION ROUTE NO 7 "NO PICKING UP OF PASSENGERS ON LEOPOLD	RN RIG LEFT IN	HT TO WARWICK AVENUE AND TURN RIGHT TO ALICE STREET AND ITO OSBORNE STREET TAXI RANK DURBAN RETURN ALONG THE
	FROM MELMOTH TAXI RANK TURN RIGHT TO VICTORIA STREET AND TURN I TO M74 AND TURN LEFT TO KING SHAKA AND TURN LEFT TO GLEDHOW MIL TURN RIGHT TO R74 AND PROCEED AND TURN LEFT TO N2 PROCEED AND UMNGENI AND TURN RIGHT TO LEOPOLD STREET TO BEREA AND RETURN	LING RO	DAD FOR DROP OFF.CONTINUE AND TUREN LEFT TO R102AND FF TO M4 TO AGYRLE ROAD AND PROCEED AND TURN LEFT TO
	FROM MELMOTH TAXI RANK TURN RIGHT TO VICTORIA STREET AND TURN RIGHT TO M74 AND TURN RIGHT M25 TO MALANDELA ROAD TURN LEFT TO AROUND BACK TO MALANDELA ROAD AND PROCEED RO R102 TO UMNGEN	JABULA	ROAD TO KWAMASHU MENS HOSTEL DROP AND TURN AND TURN
12.5	2100DG2209QU10049032 - MELMOTH TO MANDENI FROM MELMOTH TAXI RANK TURN RIGHT TO VICTORIA STREET AND TURN I P265 AND PROCEED TO ROAD NO 459 TO MANDENI TAXI RANK AND RETURI		
12.6	2100DG21005H10049028 - MELMOTH TO DENNY DALTON.		
	FROM MELMOTH TAXI RANK TO VICTORIA STREET, AND TURN RIGHT TO R6 DROP AND RETURN TO MELMOTH RANK, RETURN ON THE SAME ROUTE	6 PROC	EED TO R34 TURN RIGHT TO P514 DENNY DALTON RANK PICK AND
12.7	2100DG2100NE10049029 - MELMOTH TO NQUTHU FROM MELMOTH TAXI RANK AND RIGHT TO VICTORIA STREET PROCEED AN DROP AND REURN TO MELMOTH TAXI RANK, RETURN ON THE SAME ROUTE		N LEFT TO R68 AND PROCEED TO NQUTHU TAXI RANK PICK AND
12.8	2206Y422076I10054630 - MELMOTH TO NONGOMA FROM MELMOTH TAXI RANK TURN RIGHT TO VICTORIA STREET TURN RIGH R66 TO NONGOMA TAXI RANK DIRECT AND RETURN.	T AGAIN	I TO R66/R34 PROCEED AND PROCEED TO ULUNDI 19 TURN TO



### **GAZETTE**

LGKZNG43-2023-JAN

	Province of Kwazulu-Natal		
1)	Application Number: APP0149120	2)	Gazette Number: LGKZNG43-2023-JAN
3)	Applicant: WB MNOMIYA ID NO. 5602105806085 Association: UMZIMKHULU TAXI OWNERS ASSOCIATION	4)	Applicant Address: P O BOX264 UMZIMKULU 3297
5)	Existing Licence Holder: NOT APPLICABLE ID NO. NOT APPLICABLE	6)	Existing Licence Holder Address: NOT APPLICABLE
7)	Type of application: NEW OPERATING LICENCE	8)	Operating Licence Number: NOTAVAILABLE
9)	Vehicle Type: MINIBUS	10)	1 X 15 (SEATED) + 0 (STANDING)
11)	Region: HARRY GWALA		
12.1	3100LL21007710047955 - FROM UMZIMKULU TO DESTINATION :HARD CLYDESDALE PROCEED AND PASS IBISI TOWNSHIP PROCEED AND RIGHT TO RIIETVLEI TAXI RANK AND HOSPITAL THERE ARE DROP-OI TURN LEFT AT MAGALELA JOIN N2 DROP -OFF AND PICK-UPS PROC STREET PROCEED AND TURN LEFT JOIN FIELD STREET TO HARDIN	PASS RIETVLE FF AND PICK-UF EED AND TURN	I SECONDARY SENIOR SECONDARY SCHOOL PROCEED AND TURN PS RETURN BACK AND TURN RIGHT JOIN R56 PROCEED ABND RIGHT JOIN MARCHISON STREET AND CROSS MASGRAVE
12.2	3100LL21009Z10047056 - FROM UMZIMKULU TAXI RANK TURN RIGHT PROCEED AND PASS RIETVLEI LOCATION PROCEED AND PASS NG PROCEED AND JOIN HOPE STREET TURN RIGHT JOIN DOWER STRE	QUMARHENI JU	CTION PROCEED AND TURN RIGHT JOIN R56, PASS WIMPY
12.3	3100LL2100D510047050 - UMZIMKULU TO MATATIELE FROM UMZIMKULU TAXI RANK TURN RIGHT JOIN R56 PASS CLYDES TURN RIGHT JOIN R56 PASS WIMPY,PROCEED JOIN HOPE STREET F JOIN MARKET STREET TO MATATIELE TAXI RANK AND RETURN ON	PROCEED AND	TURN LEFT JOIN R56 PASS CEDAVILLE PROCEED AND TURN RIGHT
12.4	3100LL22068T10047952 - UMZIMKULU - PIETERMARITZBURG		
	FROM UMZIMKHULU TAXI RANK TURN LEFT JOIN R56 PASS IXOPO P JOIN ALEXANDER PROCEED TURN LEFT JOIN CHIEF ALBERT STREE JOIN BOSCHOF TURN LEFT TO SHOPRITE PIETERMARITZBURG TAX	T PROCEED TU	RN RIGHT JOIN LANGALIBALELE STREET PROCEED TURN LEFT
12.5	3100LL2206LS10047062 - UMZIMKHULU TO DURBAN UMZIMKHULU TAXI RANK TURN LEFT JOIN R56 PROCEED PASS IXOF N3 PASS CAMPEROWN PASS MARIAN HILL TOLL PLAZA PROCEED ROAD PROCEED JOIN M31 OLD MAIN ROAD (DROP OFF) AND PROCE TURN RIGHT TO BEREA ROAD JOIN WEST STREET AND TURN LEFT	AND TURN LEF	T TO M1 RICHMOND ROAD OFF RAMP TURN LEFT TO RICHMOND RIGHT TO CROMPTON ROAD TURN LEFT TO M13 PROCEED AND
	PINETOWN ALTERNATIVE ROUTE:FROM UMZIMKULU TAXI RANK TUI JOIN N3 TAKE M13 OFF RAMP PROCEED ON M13 TURN LEFT TO M31 LEFT TO M13 JOIN N3 PROCEED TURN RIGHT TO BEREA ROAD JOIN THEATRE LANE TAXI RANK.	OLD MAIN ROA	AD (DROP OFF PROCEED AND TURN RIGHT TO CROMPTON TURN
	RETURN ROUTE:FROM THEATRE LANE TAXI RANK JOIN WEST STRE MARIAN HILL,PASS CAMPER DOWN TURN LEFT TO UMLAAS ROAD T UMZIMKHULU TAXI RANK.		
12.6	3100LL3100Ll10047063 - UMZIMKULU - UMTATA		
	FROM UMZIMKULU TAXI RANK TURN RIGHT JOIN R56 PASS CLYDES RIETVLEI LOCATION AND HOSPITAL PROCEED AND TURN LEFT JOIN THERE ARE DROP OFFS PROCEED AND PASS TSOLO BRANCH PRO JOIN EAGLE STREET TO UMTATA MAIN TAXI RANK AND RETURN ON	N N2 PASS MT. A	YLIFF PASS MT. FRERE. THERE ARE DROP OFFS, PASS QUMBU. RTH CREST CROSS UMTATA BRIDGE PROCEED AND TURN RIGHT.
12.7	3100LL3100LL00047956 - UMZIMKULU - RIETVLEI		
	FROM UMZIMKHULU TAXI RANK TURN RIGHT JOIN R56 PROCEED AN PICK-UPS PASS STRAL HOEK BRANCH (DROP-OFF & PICK-UPS) PROCESS TO DUZ MATUGULU AND SLOVAS (DROP-OFFS & PICK-UPS) PROCES TO DUZ MATUGULU BRIDGE,TO MLOZANA (DROP-OFFS & PICK-UPS) PROCEE & PICK-UPS) PROCEED & CROSS ELUCINGWENI BRIDGE TO KOKSH PICK-UPS) PROCEED TO KWANKOSI STOP (DROP-OFFS & PICK-UPS) & PICK-UPS) PROCESS AND PASS KWANOBILA SCHOOL & RIETVLEI ERHAWUKA BRANCH TURN RIGHT TAXI RANK AND RETURN ON THE	OCEED TO ELUT ZE & S.DAMOYI ED AND CROSS IILL STOP (DROI PROCESS & PA J.S.S. PROCEEI	HUMENI THERE ARE (DROP-OFFS & PICK UPS) PROCESS TO THERE ARE (DROP-OFFS & PICK-UPS) PROCEED AND CROSS IBISI LOCATION TO ESIMPINTSHWENI & ESIHLAHLENI (DROP-OFFS P-OFF & PICKUPS) PROCEED TO KWANKOSI STOP (DROP-OFF & ISS GRAVE YARD TO PHOLAPAKI & MAHOBE BRANCH (DROP-OFFS
12.8	3100LL31000500047954 - FROM UMZIMKHULU TAXI RANK TURN LEFT HOPEWELL BRANCH AND TURN LEFT JOIN MARGARET STREET PAS TAXI RANK AND RETURN ONTHE ROUTE. N.B:THERE ARE PICK-UPS AND DROP-OFFS ALONG THE WAY.	T JOIN R56 PRO SS IXOPO HIGH S	CEED AND PASS CARISBROOK STATION PROCEED AND PASS AND SCHOOL PROCEED AND PASS KFC AND TURN RIGHT TO IXOPO



WE PICK AND DROP PASSENGERS TO AND FROM.

# **GAZETTE**

LGKZNG43-2023-JAN

1)	Application Number: APP0149123	2)	Gazette Number: LGKZNG43-2023-JAN
3)	Applicant: SS PHUNGULA ID NO. 7207040383089 Association: TUGELA FERRY TAXI ASSOCIATION	4)	Applicant Address: P.O BOX 2322 POMEROY 3020
5)	Existing Licence Holder: NOT APPLICABLE ID NO. NOT APPLICABLE	6)	Existing Licence Holder Address: NOT APPLICABLE
7)	Type of application: NEW OPERATING LICENCE	8)	Operating Licence Number: NOTAVAILABLE
9)	Vehicle Type: MINIBUS	10)	1 X 15 (SEATED) + 0 (STANDING)
11)	Region: UMZINYATHI		
12.1	196RCN8500T636 - FROM TUGELA FERRY TAXI RANK TURN LEFT INTO R33, STATION, CARRY ON WITH R33 TO WILSON STREET TILL SECOND ROBOTS TURN LEFT TO DUNDEE TAXI RANK, DROP OFF AND PICK UP AND RETURN	TURN L	EFT INTO WILSON STREET, TURN WITH VICTORIA STREET, THEN
12.2	196RCN8500T644 - FROM TUGELA FERRY TAXI RANK TURN LEFT INTO R33, PASS MANDLENI, PICK UP AND DROP PASS KWAPARAFFINI STRAIGHT TO M		
12.3	196RCN8500T660 - FROM TUGELA FERRY TAXI RANK TURN RIGHT INTO R33 TURN LEFT WITH P281, PASS GUNJANA PICK AND DROP AT MILWENI AREA ROUTE		
12.4	2202C722068T10052777 - TUGELA FERRY TO PIETERMARITZBURG FROM APPROVED TAXI RANK IN TUGELA FERRY INTO R33 PASS GREYTOW PIETERMARITZBURG TAXI RANK, RETURN ALONG FORWARD ROUTE IN REV		NEW HANOVER INTO OLD GREYTOWN ROAD INTO
12.5	2202DH1205GJ10052783 - TUGELA FERRY TO JOHANNESBURG: FROM APPROVED RANK IN TUGELA FERRY PASS POMEROY, DUNDEE PASS NEW CASTLE PASS VOLKSRUST, STANDERTON PASS BALFOUR INTO HEIDELBURG INTO N3 PROCEED TO JOHANNESBURG TAXI RANK OFFLOAD, LOAD AND RETURN ALONG THE FORWARD ROUTE IN RESERVE.		
12.6	2202DH2202C710052780 - TUGELA FERRY TO GREYTOWN FROM APPROVED TAXI RANK IN TUGELA FERRY INTO R33 ROADS, PASS KE ROUTE.	EATES D	RIFT - INTO GREYTOWN TAXI RANK RETURN ALONG THE SAME
12.7	2202DH2202DH00052781 - TUGELA FERRY TO POMEROY FROM APPROVED TAXI RANK IN TUGELA FERRY INTO R33 AND PROCEED T	О РОМЕ	EROY TAXI RANK, RETURN ALONG THE SAME ROUTE.
12.8	2202DH2206LS10052782 - TUGELA FERRY TO DURBAN FROM APPROVED TAXI RANK IN TUGELA FERRY INTO R33 PASS GREYTOW PASSENGERS ONLY AT PINETOWN M13, BACK INTO N3 INTO ALICE STREET IN RESERVE.		
12.9	KZPRERC2712652 - FROM TUGELA FERRY TAXI TURN LEFT INTO CARRY ON MHLANGANE, PASS JOLWAYO, PASS MASHUNKA, PASS NKASENI INTO WEE AND RETURN ALONG THE SAME ROUTE.		



3100LL8100JS10047961 - FROM:UMZIMKULU TO STANDERTON (SECUNDA)

12.6

### **GAZETTE**

LGKZNG43-2023-JAN

**REGION: ALL** 

Application Number: APP0149124 Gazette Number: LGKZNG43-2023-JAN 2) Applicant Address: 3) Applicant: NS MAFU 4) ID NO. 5702025784089 Association: UMZIMKULU UNCEDO SERVICE TAXI ASSOCIATION STARFORDPOST UMZIMKHULU Existing Licence Holder: NOT APPLICABLE **Existing Licence Holder Address:** 5) 6) **ID NO.** NOT APPLICABLE NOT APPLICABLE Type of application: NEW OPERATING LICENCE 7) 8) **Operating Licence Number: NOTAVAILABLE** 1 X 15 (SEATED) + 0 (STANDING) 9) Vehicle Type: MINIBUS 10) Region: HARRY GWALA 11) 12.1 2202D4220B7500175689 - UMZIMKHULU TO SEKALANI. FROM UMZIMKHULU TAXI RANK TURN RIGHT JOIN P416 (R56) PROCEED AND PASS CLYDESDALE PROCEED AND PASS ETEMBI AND PASS IBISI PROCEED AND PASS RIETYLEI PROCEED AND PASS MAGLELA (MABER) PROCEED AND PASS INGELI FOREST MOTEL PROCEED AND TURN RIOGHT JOIN P750 PROCEED LANGEWANGHT OFFICES PROCEED AND PASS KWAFILE LOCATION PROCEED AND PASS REEDSDALE LOCATION PROCEED AND PASS KWAMADLATHU FARM PROCEED AND PASS NCAMBLE LOCATION TO UMZIMKHULU SEKALANI TAXI RANK (ON THE RIGHT) AND RETURN ON THE SAME ROUTE.NB.THERE ARE PICK UPS AND DROPOFFS ALONG THE WAY. 3100LL12059J10047959 - FROM:UMZIMKULU TO JOHANNESBURG: FROM UMZIMKULU TAXI RANK TURN LEFT JOIN R56 PASS IXOPO PROCEED AND RICHMOND PROCEED AND JOIN ALEXANDER ROAD TURN LEFT AND JOIN CHIEF ALBERT LUTHULI STREET PROCEED JOIN HOWICK ROAD JOIN N3 12.2 PROCEED JOIN HOWICK ROAD JOIN N3 PROCEED AND PASS HOWICK, MOOI RIVER PROCEED AND PASS TUGELA PLAZA PROCEED AND PASS VAN RENEEN PROCEED AND PASS MENTROSE PROCEED JOIN N5 TURN RIGHT TO HARRISMITH TAXI RANK, THERE ARE DROP-OFFS PROCEED JOIN N3 TO WARDEN PROCEED AND PASS VILLIERS TOLL PLAZA PROCEED AND PASS HILDELBURG PROCEED AND TURN LEFT TO VOLSRORUS TAXI RANK THERE ARE DROP-OFFS AND JOIN AS PROCEED AND TURN LEFT JOIN WE TURN LEFT TO CITYDEEP. THERE ARE DROP-OFFS PROCEED JOIN HARROWED AND TURN LEFT TO CITYDEEP. THERE ARE DROP-OFFS PROCEED JOIN HARROW ROAD THROUGH COMMISIONER STREET PROCEED AND TURN RIGHT JOIN RISSIK STREET PROCEED TURN RIGHT JOIN DEVILLIERS STREET, TRUMPH STREET TURN RIGHT TO (WEST GATE) SELBY, MARTIN STREET. THERE ARE DROP-OFFS PROCEED AND TURN LEFT JOIN MISSIK STREET PROCEED AND JOIN BREE STREET THERE ARE DROP-OFFS PROCEED TURN LEFT JOIN RISSIK STREET PROCEED TURN LEFT JOIN RISSIK STREET PROCEED TURN LEFT JOIN RISSIK STREET PROCEED TURN LEFT JOIN RISSIK STREET PROCEED TURN LEFT JOIN RISSIK STREET PROCEED TURN LEFT JOIN RISSIK STREET PROCEED TURN LEFT JOIN RISSIK STREET PROCEED TURN LEFT JOIN RISSIK STREET PROCEED TURN LEFT JOIN RISSIK STREET PROCEED TURN LEFT JOIN RISSIK STREET PROCEED TURN LEFT JOIN RISSIK STREET PROCEED TURN LEFT JOIN RISSIK STREET PROCEED TURN LEFT JOIN RISSIK STREET PROCEED TURN LEFT JOIN RISSIK STREET PROCEED TURN LEFT JOIN RISSIK STREET PROCEED TURN LEFT JOIN RISSIK STREET PROCEED TURN RIGHT JOIN DEVILLIERS STREET PROCEED AND TURN LEFT TO JOHANNESBURG PARK CITY TAXI RANK AND RETURN ON THE PROPERTY OF THE PROPERTY OF THE PROCEED TURN LEFT TO JOHANNESBURG PARK CITY TAXI RANK AND RETURN ON THE PROPERTY OF THE PROCEED TURN LEFT TO JOHANNESBURG PARK CITY TAXI RANK AND RETURN ON THE PROPERTY OF THE PROPE THE SAME ROUTE 3100LL21007710047955 - FROM UMZIMKULU TO DESTINATION :HARDING FROM UMZIMKULU TAXI RANK TURN RIGHT JOIN R56 PROCEED AND PASS CLYDESDALE PROCEED AND PASS IBISI TOWNSHIP PROCEED AND PASS RIETVLEI SECONDARY SENIOR SECONDARY SCHOOL PROCEED AND TURN RIGHT TO RIETVLEI TAXI RANK AND HOSPITAL THERE ARE DROP-OFF AND PICK-UPS RETURN BACK AND TURN RIGHT JOIN R56 PROCEED ABND TURN LEFT AT MAGALELA JOIN N2 DROP -OFF AND PICK-UPS PROCEED AND TURN RIGHT JOIN MARCHISON STREET AND CROSS MASGRAVE STREET PROCEED AND TURN LEFT JOIN FIELD STREET TO HARDING TAXI RANK AND RETURN ON THE SAME ROUTE. 12.3 3100LL21009Z10047056 - FROM UMZIMKULU TAXI RANK TURN RIGHT JOIN R576 PROCEED PASS CLYDSDALE J.S.S. PROCEED AND PASS IBISI/ SHIP PROCEED AND PASS RIETVLEI LOCATION PROCEED AND PASS NGQUMARHENI JUCTION PROCEED AND TURN RIGHT JOIN R56, PASS WIMPY PROCEED AND JOIN HOPE STREET TURN RIGHT JOIN DOWER STREET TO KOKSTAD TAXI RANK AND RETURN ON THE SAME ROUTE. 12.4 3100LL3100LL00047956 - UMZIMKULU - RIETVLEI FROM UMZIMKHULU TAXI RANK TURN RIGHT JOIN R56 PROCEED AND PASS CLYDESDALE PASS MABHOLIDI BRANCH AND THERE ARE DROP-OFFS & PICK-UPS) PROCEED TO ELUTHUMENI THERE ARE (DROP-OFFS & PICK UPS) PROCESS TO KWAZULU AND SLOVAS (DROP-OFFS & PICK-UPS) PROCESS TO DUZE & S.DAMOYI THERE ARE (DROP-OFFS & PICK-UPS) PROCEED AND CROSS KWAZULU AND SLOVAS (DROP-OFFS & PICK-UPS) PROCESS TO DUZE & S.DAMOTT THERE ARE (DROP-OFFS & PICK-UPS) PROCEED AND CROSS IDISI LOCATION TO ESIMPINTSHWENI & ESIHLAHLENI (DROP-OFFS & PICK-UPS) PROCEED & CROSS ELUCINGWENI BRIDGE TO KOKSHILL STOP (DROP-OFF & PICKUPS) PROCEED TO KWANKOSI STOP (DROP-OFF & PICKUPS) PROCEED TO KWANKOSI STOP (DROP-OFFS & PICK-UPS) PROCESS & PASS GRAVE YARD TO PHOLAPAKI & MAHOBE BRANCH (DROP-OFFS & PICK-UPS) PROCESS AND PASS KWANOBILA SCHOOL & RIETVLEI J.S.S. PROCEED AND CROSS DONKERHOEK BRIDGE & PASS BRIDGE PASS ERHAWUKA BRANCH TURN RIGHT TAXI RANK AND RETURN ON THE SAME ROUTE.

310ULB10US310047961 - FHOM:00UZINKULU 10 STANDERTON (SECUNDA)
FROM UMZIMKULU TAXI RANK LEFT JOIN R56 PASS IXOPO PROCEED AND PASS RICHMOND PROCEED AND UMLAZI ROAD,THORNVILLE PROCEED
AND JOIN ALEXANDER ROAD TURN LEFT JOIN CHIEF ALBERT STREET PROCEED AND JOIN HOWICK ROAD JOIN N3 PASS HOWICK,MOOI RIVER
PROCEED AND PASS HARRISMITH, WARDEN PROCEED TURN LEFT JOIN R103 PROCEED TURN RIGHT JOIN R34 PASS VREDE STANDERTON AND JOIN
R546 PROCEED AND PASS CHARLICILIES PROCEED AND TURN LEFT JOIN NXIMENI STREET PROCEED AND TURN RIGHT TO MBALENTLE TAXI RANK
(BLUE TAXI RANK) AND RETURN ON THE SAME ROUTE.



## **GAZETTE**

LGKZNG43-2023-JAN

1)	Application Number: APP0149127	2)	Gazette Number: LGKZNG43-2023-JAN
3)	Applicant: SS PHUNGULA ID NO. 7207040383089 Association: TUGELA FERRY TAXI ASSOCIATION	4)	Applicant Address: P.O BOX 2322 POMEROY 3020
5)	Existing Licence Holder: NOT APPLICABLE ID NO. NOT APPLICABLE	6)	Existing Licence Holder Address: NOT APPLICABLE
7)	Type of application: NEW OPERATING LICENCE	8)	Operating Licence Number: NOTAVAILABLE
9)	Vehicle Type: MINIBUS	10)	1 X 15 (SEATED) + 0 (STANDING)
11)	Region: UMZINYATHI		
12.1	196RCN8500T620 - FROM TUGELA FERRY TAXI RANK, TURN LEFT WITH MBANGWENI, OPHATE, OPHATE, THEN TURN LEFT WITH P73 TO R74, TH WITH RETIEF, TURN LEFT WITH BELL STREET, TURN RIGHT WITH VOOR WITH PASSENGERS USING THE SAME ROUTE.	IEN TURN R	RIGHT WITH R74 STRAIGHT TO RETIEF STREET, THEN TURN LEFT
12.2	196RCN8500T636 - FROM TUGELA FERRY TAXI RANK TURN LEFT INTO R STATION, CARRY ON WITH R33 TO WILSON STREET TILL SECOND ROBC TURN LEFT TO DUNDEE TAXI RANK, DROP OFF AND PICK UP AND RETU	DTŚ, TURN L	LEFT INTO WILSON STREET, TURN WITH VICTORIA STREET, THEN
12.3	196RCN8500T644 - FROM TUGELA FERRY TAXI RANK TURN LEFT INTO R PASS MANDLENI, PICK UP AND DROP PASS KWAPARAFFINI STRAIGHT T		
12.4	196RCN8500T660 - FROM TUGELA FERRY TAXI RANK TURN RIGHT INTO TURN LEFT WITH P281, PASS GUNJANA PICK AND DROP AT MILWENI AF ROUTE		
12.5	2202C722068T10052777 - TUGELA FERRY TO PIETERMARITZBURG FROM APPROVED TAXI RANK IN TUGELA FERRY INTO R33 PASS GREYT PIETERMARITZBURG TAXI RANK, RETURN ALONG FORWARD ROUTE IN		NEW HANOVER INTO OLD GREYTOWN ROAD INTO
12.6	2202DH1205GJ10052783 - TUGELA FERRY TO JOHANNESBURG: FROM APPROVED RANK IN TUGELA FERRY PASS POMEROY, DUNDEE P. HEIDELBURG INTO N3 PROCEED TO JOHANNESBURG TAXI RANK OFFICE		
12.7	2202DH2202C710052780 - TUGELA FERRY TO GREYTOWN FROM APPROVED TAXI RANK IN TUGELA FERRY INTO R33 ROADS, PASS ROUTE.	S KEATES D	RIFT - INTO GREYTOWN TAXI RANK RETURN ALONG THE SAME
12.8	2202DH2202DH00052781 - TUGELA FERRY TO POMEROY FROM APPROVED TAXI RANK IN TUGELA FERRY INTO R33 AND PROCEE	ED TO POME	EROY TAXI RANK, RETURN ALONG THE SAME ROUTE.
12.9	2202DH2206LS10052782 - TUGELA FERRY TO DURBAN FROM APPROVED TAXI RANK IN TUGELA FERRY INTO R33 PASS GREYT PASSENGERS ONLY AT PINETOWN M13, BACK INTO N3 INTO ALICE STR IN RESERVE.		



LGKZNG43-2023-JAN

**REGION: ALL** 

Application Number: APP0149130

Applicant: KE MBHELE ID NO. 7301215858080

3)

Association: UMZIMKULU UNCEDO SERVICE TAXI ASSOCIATION

5) Existing Licence Holder: NOT APPLICABLE

**ID NO.** NOT APPLICABLE

7) Type of application: NEW OPERATING LICENCE

9) Vehicle Type: MINIBUS11) Region: HARRY GWALA

ID NO. NOT AFFLICABLE

8) Operating Licence Number: NOTAVAILABLE

**Existing Licence Holder Address:** 

Gazette Number: LGKZNG43-2023-JAN

10) 1 X 15 (SEATED) + 0 (STANDING)

Applicant Address:

NOT APPLICABLE

UMZIMKHULU

11) Region: HARRY GWALA

12.1 | 12202D4220B7500175689 - UMZIMKHULU TO SEKALANI.

FROM UMZIMKHULU TAXI RANK TURN RIGHT JOIN P416 (R56) PROCEED AND PASS CLYDESDALE PROCEED AND PASS ETEMBI AND PASS IBISI PROCEED AND PASS RIETVLEI PROCEED AND PASS MAGLELA (MABER) PROCEED AND PASS INGELI FOREST MOTEL PROCEED AND TURN RIOGHT JOIN P750 PROCEED LAND EASS REEDSDALE LOCATION PROCEED AND PASS READ AND PASS REEDSDALE LOCATION PROCEED AND PASS ROMANDLATHU FARM PROCEED AND PASS NOAMBLE LOCATION TO UMZIMKHULU SEKALANI TAXI RANK (ON THE RIGHT) AND RETURN ON THE SAME ROUTE.NB.THERE ARE PICK UPS AND DROPOFFS ALONG THE WAY.

2)

4)

6)

- 12.2 3100LL12059J10047959 FROM:UMZIMKULU TO JOHANNESBURG: FROM UMZIMKULU TAXI RANK TURN LEFT JOIN R56 PASS IXOPO PROCEED AND RICHMOND PROCEED AND JOIN ALEXANDER ROAD TURN LEFT. AND JOIN CHIEF ALBERT LUTHULI STREET PROCEED JOIN HOWICK ROAD JOIN N3 PROCEED AND PASS HOWICK, MOOI RIVER PROCEED AND PASS TUGELA PLAZA PROCEED AND PASS VAN RENEEN PROCEED AND PASS MENTROSE PROCEED JOIN N5 TURN RIGHT TO HARRISMITH TAXI RANK, THERE ARE DROP-OFFS PROCEED JOIN N3 TO WARDEN PROCEED AND PASS VILLIERS TOLL PLAZA PROCEED AND PASS HILDELBURG PROCEED AND TURN LEFT TO VOLSRORUS TAXI RANK THERE ARE DROP-OFFS AND JOIN N3 PROCEED AND TURN LEFT JOIN M2 TURN LEFT TO CITYDEEP. THERE ARE DROP-OFFS PROCEED JOIN HARROW ROAD THROUGH COMMISIONER STREET PROCEED AND TURN RIGHT JOIN RISSIK STREET PROCEED TURN RIGHT JOIN DEVILLIERS STREET, TRUMPH STREET TURN RIGHT TO (WEST GATE) SELBY, MARTIN STREET. THERE ARE DROP-OFFS PROCEED AND TURN LEFT JOIN RISSIK STREET PROCEED TURN LEFT JOIN MTEMI PILISO STREET PROCEED AND JOIN BREE STREET THERE ARE DROP-OFFS PROCEED TURN LEFT JOIN RISSIK STREET PROCEED TURN LEFT JOIN RIGHT JOIN DEVILLIERS STREET TURN LEFT JOIN WANDERERS STREET PROCEED AND TURN LEFT TO JOHANNESBURG PARK CITY TAXI RANK AND RETURN ON THE SAME ROUTE.
- 12.3

  3100LL21007710047955 FROM UMZIMKULU TO DESTINATION :HARDING FROM UMZIMKULU TAXI RANK TURN RIGHT JOIN R56 PROCEED AND PASS CLYDESDALE PROCEED AND PASS IBISI TOWNSHIP PROCEED AND PASS RIETVLEI SECONDARY SENIOR SECONDARY SCHOOL PROCEED AND TURN RIGHT TO RIETVLEI TAXI RANK AND HOSPITAL THERE ARE DROP-OFF AND PICK-UPS RETURN BACK AND TURN RIGHT JOIN R56 PROCEED ABND TURN LEFT AT MAGALELA JOIN N2 DROP -OFF AND PICK-UPS PROCEED AND TURN RIGHT JOIN MARCHISON STREET AND CROSS MASGRAVE STREET PROCEED AND TURN LEFT JOIN FIELD STREET TO HARDING TAXI RANK AND RETURN ON THE SAME ROUTE.
- 12.4 3100LL21009Z10047056 FROM UMZIMKULU TAXI RANK TURN RIGHT JOIN R576 PROCEED PASS CLYDSDALE J.S.S. PROCEED AND PASS IBISI/ SHIP PROCEED AND PASS RIETVLEI LOCATION PROCEED AND PASS NGQUMARHENI JUCTION PROCEED AND TURN RIGHT JOIN R56, PASS WIMPY PROCEED AND JOIN HOPE STREET TURN RIGHT JOIN DOWER STREET TO KOKSTAD TAXI RANK AND RETURN ON THE SAME ROUTE.
- 12.5 3100LL3100LL00047956 UMZIMKULU RIETVLEI

FROM UMZIMKHULU TAXI RANK TURN RIGHT JOIN R56 PROCEED AND PASS CLYDESDALE PASS MABHOLIDI BRANCH AND THERE ARE DROP-OFFS & PICK-UPS) PROCESD TO ELUTHUMENI THERE ARE (DROP-OFFS & PICK UPS) PROCESS TO KWAZULU AND SLOVAS (DROP-OFFS & PICK-UPS) PROCESS TO DUZE & S.DAMOYI THERE ARE (DROP-OFFS & PICK-UPS) PROCEED AND CROSS MATUGULU BRIDGE, TO MLOZANA (DROP-OFFS & PICK-UPS) PROCEED AND CROSS IBISI LOCATION TO ESIMPINTSHWENI & ESIHLAHLENI (DROP-OFFS & PICK-UPS) PROCEED & CROSS ELUCINGWENI BRIDGE TO KOKSHILL STOP (DROP-OFF & PICKUPS) PROCEED TO KWANKOSI STOP (DROP-OFF & PICKUPS) PROCEED TO KWANKOSI STOP (DROP-OFFS & PICK-UPS) PROCEED TO KWANKOSI STOP (DROP-OFFS & PICK-UPS) PROCESS AND PASS KWANOBILA SCHOOL & RIETVLEI J.S.S. PROCEED AND CROSS DONKERHOEK BRIDGE & PASS BRIDGE PASS ERHAWUKA BRANCH TURN RIGHT TAXI RANK AND RETURN ON THE SAME ROUTE.

12.6

\$100LL8100JS10047961 - FROM:UMZIMKULU TO STANDERTON (SECUNDA)
FROM UMZIMKULU TAXI RANK LEFT JOIN R56 PASS IXOPO PROCEED AND PASS RICHMOND PROCEED AND UMLAZI ROAD, THORNVILLE PROCEED
AND JOIN ALEXANDER ROAD TURN LEFT JOIN CHIEF ALBERT STREET PROCEED AND JOIN HOWICK ROAD JOIN N3 PASS HOWICK, MOOI RIVER
PROCEED AND PASS HARRISMITH, WARDEN PROCEED TURN LEFT JOIN R103 PROCEED TURN RIGHT JOIN R34 PASS VREDE STANDERTON AND JOIN
R546 PROCEED AND PASS CHARLICILIES PROCEED AND TURN LEFT JOIN NXIMENI STREET PROCEED AND TURN RIGHT TO MBALENTLE TAXI RANK
(BLUE TAXI RANK) AND RETURN ON THE SAME ROUTE.



LGKZNG43-2023-JAN

**REGION: ALL** 

Application Number: APP0149132 1)

3) Applicant: JT QWABE ID NO. 6703275293085

Association: KLIPRIVER TAXI ASSOCIATION

**Existing Licence Holder:** NOT APPLICABLE **ID NO.** NOT APPLICABLE

Type of application: NEW OPERATING LICENCE

4) Applicant Address:

LADYSMITH

2)

**Existing Licence Holder Address:** 6)

NOT APPLICABLE

Operating Licence Number: LKNKZN0141862 8)

Gazette Number: LGKZNG43-2023-JAN

1 X 15 (SEATED) + 0 (STANDING) 10)

Vehicle Type: MINIBUS 9) Region: UTHUKELA

12.1 2202DH2100BF00051106 - EZAKHENI TO LADYSMITH/EMNAMBITHI

5)

7)

11)

INBOUND.
FROM APPROVED TAXI RANK AT SECTION E SUPERMARKET, CHIEF LUTHULI STREET TURN RIGHT INTO MOSES MABIDA STREET, TURN LEFT INTO P333 ROAD, TURN RIGHT INTO PIETERS ROAD, TURN LEFT TO HELPMEKAAR ROAD, DANSKRAAL LOAD AND OFFLOAD, PROCEED TO HELPMEKAAR ROAD, TURN LEFT INTO NEWCASTLE ROAD AND TURN RIGHT INTO ALFRED STREET, TURN LEFT INTO CRAWSHAW ROAD INTO LYELL STREET TURN LEFT INTO LYELL STREET, ALTERNATIVELY, PROCEED ALONG ALFRED STREET TURN LEFT INTO MURCHISON STREET OFF LOAD ALONG MURCHISON AND TURN LEFT INTO KING STEED AND LEFT INTO LYELL STREET AND

OUTROUND

TO THE TOTAL THE

NB: LOAD AND OFFLOAD AT APPROVED AREAS ONLY

2202DH2100BF00051107 - EZAKHENI E SECTION TO PIETERS INDUSTRIAL AREA. 12.2

FROM SECTION E SUPERMARKET, CHIEF LUTHULI STREET TURN LEFT INTO MOSES MABIDA STREET ALONG MOSES MABIDA STREET, ALONG MOSES MADIBA, TURN RIGHT INTO RHOLÍHLANHLA ROAD, ALONG RHOLIHLANHLA INTO PIETERS INDUSTRIAL AREA

FROM SECTION E SUPERMARKET, CHIEF ALBERT LUTHULI STREET, TURN RIGHT INTO MOSES MADIBA STREET, ALONG MOSES MADIBA STREET, TURN LEFT INTO P333 ROAD, ALONG P333 ROAD, INTO PIETERS INDUSTRIAL AREA.

12.3 2202DH2202DH00051141 - CONDITIONS/BESTRICTIONS

PASSENGERS MAY BE PICKED UP AND/OR SET DOWN ONLY AT DESIGNATED TAXI BANK OR TAXI STOP, WHICH SHALL EXCLUDE BUS STOPS

ON THE INBOUND TRIP TO DURBAN, NEWCASTLE, DUNDEE, COLENSO, GREYTOWN NO PASSENGERS MAY BE PICKED UP ENROUTE FROM LEAVING THE MAGISTERIAL OF KLIPRIVER UNTIL REACHING THE DESTINATION RANK.

ON THE RETURN TRIP TO KKLIPRIVER, NO PASSENGERS MAY BE SET DOWN UNTIL REACHING THE MAGISTERIAL DISTRICT OF KLIPRIVER.

ENTRY OR RANKING ON PRIVATE PROPERTY IS NOT PERMITTED WITHOUT PERMISSION OF THE LANDLORD, A COPY OF WHICH MUST BE SUPPLIED TO THE BOARD BEFORE ISSUE OPERATING LICENCE.

WITHOUT HAVING ENTERED INTO AN AGREEMENT WITH OTHER OPERATORS ON A COMMON ROUTE, AS CONTEMPLATED BY SECTION 88 (2) (B) OF ACT 22 OF 2000, THE PICKING UP OR SETTING DOWN OF PASSENGERS ON SUCH ROUTE IS NOT PERMITTED. A COPY OF SUCH AGREEMENT MUST BE SUPPLIED TO THE BOARD.

AT RANKS, WHETHER ON -STREET OR OFF-STREET, ONLY THE TAXIS THAT CAN BE ACCOMMODATED IN THE DEMARCATED AREA MAY OCCUPY THE RANK. EXCESS VEHICLES MUST HOLD ELSEWHERE AT DESIGNATED HOLDING AREAS.

RANK PERMITS OR LETTERS OF AUTHORITY MUST BE PRODUCED IN RESPECT OF ALL RANKS IN MUNICIPAL ARREARS, IN PARTICULAR MAJOR TOWNS AND CITIES.

THE ALLOCATION OF ANY ROUTE OR PORTION OF A ROUTE IS SUBJECT TO THE CONDITION THAT IT HAS BEEN APPROVED AND ALLOCATED IN GOOD FAITH AND THAT SUCH ROUTE WILL BE INVALID SHOULD IT TRANSPIRE THAT THE ROUTE OR PORTION THEREOF WILL, OR HAS CAUSED CONFLICT DUE TO IT HAVING BEEN APPROVED BASED ON INCORRECT OR FALSE INFORMATION SUPPLIED TO THE BOARD OR AS A RESULT OF AN ERROR. IN SUCH INSTANCE THE OPERATING LICENCE MUST BE RETURNED TO THE BOARD FOR CORRECTION.

THE VEHICLE MUST BE COVERED BY MOTOR VEHICLE INSURANCE AS WELL AS PERSONAL LIABILITY INSURANCE.

2202DH2202DH00054941 - QINISA TO LADYSMITH/LYELL STREET TAXI RANK. 12.4

INBOUND.
FROM QINISA TAXI RANK ,ALONG QINISA ROAD INTO PIETERS INDUSTRIAL AREA PICK UP OR OFFLOAD PASSENGERS AND PROCEED ALONG QINISA ROAD TURN RIGHT INTO PIETERS ROAD ALONG PIETERS ROAD TURN LEFT INTO HELPMEKAAR ROAD,ALONG HELPMEKAAR ROAD TURN LEFT INTO NEWCASTLE N11 ALONG NEWCASTLE ROAD N11 TURN LEFT INTO THOMPSON ROAD INTO ILLING ROAD OFFLOAD ALONG ILLING ROAD TURN RIGHT INTO ALONG ALFRED STREET ALONG ALFRED STREET TURN LEFT INTO CRAWSHAW ROAD ALONG CRAWSHAW ROAD INTO LYELL STREET ALONG LYELL STREET TURN LEFT INTO LYELL STREET TAXI RANK.

THOM ALFRED STREET TURN LEFT INTO MURCHISON STREET ALONG MURCHISON STREET TURN LEFT INTO KING STREET, ALONG KING STREET TURN LEFT INTO LYELL STREET, ALONG LYELL STREET TURN RIGHT INTO LYELL STREET TAXI RANK.

FROM LYELL STREET TAXI RANK TURN LEFT INTO QUEEN STREET ALONG QUEEN STREET TURN RIGHT INTO LYELL STREET INTO CRAWSHAW ROAD ALONG CRAWSHAW ROAD INTO NEWCASTLE ROAD N11 ALONG NEWCASTLE N11 TURN RIGHT INTO HELPMEKAAR ROAD ALONG HELPMEKAAR ROAD TURN RIGHT INTO PIETERS ROAD ALONG PIETERS ROAD TURN LEFT INTO QINISA ALONG QINISA ROAD INTO QINISA TAXI RANK.



LGKZNG43-2023-JAN

1)	Application Number: APP0149139	2)	Gazette Number: LGKZNG43-2023-JAN
3)	Applicant: B NQUKU ID NO. 7803035693084 Association: KOKSTAD TAXI OWNERS ASSOCIATION	4)	Applicant Address: 399 NYOKANA ROAD BHONGWENI KOKSTAD 4700
5)	Existing Licence Holder: NOT APPLICABLE ID NO. NOT APPLICABLE	6)	Existing Licence Holder Address: NOT APPLICABLE
7)	Type of application: NEW OPERATING LICENCE	8)	Operating Licence Number: NOTAVAILABLE
9)	Vehicle Type: MINIBUS	10)	1 X 15 (SEATED) + 0 (STANDING)
11)	Region: HARRY GWALA		
12.1	21009Z21004R10052948 - KOKSTAD TO DURBAN FROM DOWER STREET (KOKSTAD TAXI RANK) ALONG MAIN STREET, JOIN G UMZIMKULU, IXOPO, RICHMOND AND THORNVILLE JOIN UMLAAS ROAD TO I STREET INTO BEREA TAXI RANK IN DURBAN. ON RETURN FROM BEREA TAX INTO N3 AND USE THE FORWARD ROUTE TO KOKSTAD IN REVERSE.	N3 TO GF	REY/ BROAD STREET TO SMITH STREET TO M4 TO BROOK
12.2	22024E11008Z10052951 - KOKSTAD TO JOHANNESBURG FROM DOWER STREET (KOKSTAD TAXI RANK) JOIN MAIN STREET, GROOM : R56 TO UMZIMKULU, IXOPO, RICHMOND JOIN R617 JOIN ALEXANDRA ROAD HOWICK, MOOI RIVER, HARRISMITH, WARDEN, VILLERS, HIELDELBERG, BOY BREE STREET TO WANDERERS STREET TO PARK STATION TAXI RANK. ON IUSE THE SAME ROUTE TO KOKSTAD IN REVERSE.	TO COM	MERCIAL ROAD IN PIETERMARITZBURG, JOIN N3 DROP AND PASS SPRUIT AND ALBERTON STREET JOIN M2 TO RISSIK STREET TO
12.3	22024E11008Z10052953 - KOKSTAD TO JOHANNESBURG FROM DOWER STREET (KOKSTAD TAXI RANK) INTO MAIN STREET JOIN R39 BULWER, BOSTON, MPOPHOMENI, JOIN N3 AT HOWICK THEN DROP AND PASTREET REJOIN THE N11 THEN DROP AND PASS LADYSMITH, DANHAUSER, R546/R547/R50 AND ALONG R546 DROP AND PASS EMBALENHLE SECUNDA GERMISTON TO M2 TO RISSIK STREET TO BREE STREET TO WANDERERS SRETURN JOIN WOLMARANS STREET TO M2 HIGHWAY TO N3 AND VIA THE S	SS MOO NEWCA TO LEAN TREET 1	IRIVER, ESTCOURT, JOIN N11 TO LADYSMITH THROUGH MAIN STEL, VOLKRUST, JOIN R23 TO STANDERTON ALONG R23/ IDRA,JOIN N17 DROP AND PASS DEVON, SPRINGS, BRAKPAN, O PARK STATION TAXI RANK IN JOHANNESBURG AND ON
12.4	22024E1205GJ10052950 - KOKSTAD TO JOHANNESBURG FROM DOWER STREET (KOKSTAD TAXI RANK) INTO MAIN STREET, JOIN R3 BOSTON, MPOPHOMENI, JOIN N3 AT HOWICK DROP AND PASS MOOI RIVER, ALBERTON, JOIN M2 TO RISSIK STREET, INTO DE VILLERS STREET TO JOHA JOIN WOLMARANS STREET TO M2 HIGHWAY TO N3 AND USE SAME ROUTE	HARRIS	MITH, WARDEN, VILLERS, HEILDBERG, BOKSBURG, SPRUIT, JRG TAXI RANK AT PARK STATION IN GAUTENG, AND ON RETURN
12.5	22024E1205GJ10127435 - KOKSTAD TO CARLTONVILLE.		
	FROM DOWER STREET, MAIN STREET JOIN R394 TO FRANKLIN TO SWARTBE BULWER, BOSTON, MPHOPHOMENI, JOIN N3 AT HOWICK DROP OFF PASSENG DEVON, SPRINGS, BRAKPAN, GERMISTON TO M2 TO RISSIK STREET TO BREE JOHANNESBURG TO KRUGERSDORP TO WESTONORIIA, BEKKERSDALE TO 0 JOHANNESBURG AND JOIN WOLMARANS STREET TO M2 HIGHWAY TO N3 A	SERS AN STREE CARLTOI	D PASS MOOI RIVER,ESTCOURT,PASS I TO WANDERERS STREET TO PARK STATION TAXI RANK IN WILLE TAXI RANK AND BACK THE SAME ROUTE TO
12.6	22024E21009Z00052941 - KOKSTAD TO LUSIKISIKI FROM KOKSTAD TAXI RANK IN DOWER STREET JOIN MAIN STREET, JOIN HO FLAGSTAFF TAXI RANK IN MAIN STREET PASS R61 TO LUSIKISIKI TAXI RANK REVERSE.		
12.7	22024E2100H310052944 - KOKSTAD TO PIETERMARITZBURG.		
	FROM DOWER STREET (KOKSTAD TAXI RANK) JOIN MAIN STREET, GROOM STREET REJOIN R56 DROP AND PASS UMZIMKULU, IXOPO, RICHMOND, THO ALEXANDRA STREET / ROAD TO FRENCH ROAD TO EDENDALE ROAD/R103/ITAXI RANK IN PIETERMARITZBURG AND ON RETURN SAME ROUTE TO KOKS	RNVILLE 1170 TO S	E, JOIN STATION ROAD
12.8	22024E2100H310052945 - KOKSTAD TO PIETERMARITZBURG.		
	FROM DOWER STREET (KOKSTAD TAXI RANK) ALONG MAIN STREET JOIN R AND PASS UNDERBERG R617 BULWER AND BOSTON JOIN M70/ EDENDALE ROAD TO STATION ROAD TO TAXI RANK IN PIETERMA RETURN SAME ROUTE TO KOKSTAD		
12.9	22024E22019O10052934 - 1.KOKSTAD TO UMTATA FROM DOWER STREET (KOKSTAD TAXI RANK), JOIN MAIN STREET, TURN TO PASS PAKADE STATION N2 TURN OFF TO NTSIZWE ROAD IN MOUNT AYLIFF QUMBU, N2 TO TSOLO N2 UMTATA THROUGH MADERIA STREET TO YOLK STO KOKSTAD.	TAXI RA	NK, JOIN R56 TO MOUNT FRERE TAXI RANK AT MAIN ROAD, N2 TO
12.10	22024E22019O10052935 - KOKSTAD TO MATATIELE FROM DOWER STREET (KOKSTAD TAXI RANK) JOIN MAIN STREET, JOIN BAF CEDARVILLE R56 TO MAIN STREET TAXI RANK IN MATATIELE AND ON RETU		
12.11	22024E22024E00052943 - KOKSTAD TO TABANKULU FROM KOKSTAD TAXI RANK DOWER STREET JOIN MAIN STREET, TURN TO ( PASS PAKADE STATION TURN OFF TO NTSIZWA STREET DROP AT TAXI RAN AND ON RETURN SAME ROUTE TO KOKSTAD IN REVERSE.		
12.12	22024E22024E00052947 - 9.KOKSTAD TO MOUNT AYLIFF		
	FROM DOWER STREET (KOKSTAD TAXI RANK) ALONG MAIN STREET, JOIN G PASSENGERS), PASS PAKADE STATION INTO NTSIZWA ROAD, INTO MOUNT		



LGKZNG43-2023-JAN

12.13	22024E22024E00052949 - 11.FROM KOKSTAD TO OTHER PROVINCES: FREESTATE, GAUTENG, CAPE, ETC.
	FROM DOWER STREET (KOKSTAD TAXI RANK) REJOIN MAIN STREET, JOIN HOPE STREET, REJOIN R56 TO UMZIMKULU DROP AND PASS IXOPO, RICHMOND, THORNVILLE JOIN ALEXANDRA ROAD TO COMMERCIAL ROAD IN PIETERMARITZBURG, JOIN N3 DROP AND PASS HOWICK, HARRISMITH, WARDEN TO R103 TO R546 VREDE, PERDEKOP TO STANDERTON THROUGH R50/R546/R547/R25 AND ALONG R547 TO EMBALENHLE TAXI RANK IN MPUMALANGA AND ON RETURN BY THE SAME ROUTE TO KOKSTAD.
12.14	22024E22024E00052955 - KOKSTAD TO GCADINJA FROM DOWER STREET TAXI RANK INTO MURRAY STREET, INTO MAKAE ROAD, INTO STEMERE STREET, INTO MATHE STREET, INTO MASINYANE ROAD, INTO MOYANA ROAD, INTO JULY ROAD, INTO SIWELA LANE, INTO NKOYNA ROAD, INTO GCADINJA ROAD AND RETURN.
12.15	22024E22024E00052956 - KOKSTAD TO FRANKLIN FROM (KOKSTAD TAXI RANK) DOWER STREET ALONG MAIN STREET, HOPE STREET, JOIN R56 TO PAKADE STATION, JOIN R61 TO FORT DONALD AND RETURN ALONG THE SAME ROUTE TO KOKSTAD. FROM KOKSTAD TAXI RANK DOWER STREET, JOIN MAIN STREET, JOIN R394 TO FRANKLIN R617 AND BACK ON THE SAME ROUTE TO KOKSTAD.
12.16	22024E22024E00052957 - KOKSTAD TO GOGELA FROM KOKSTAD TAXI RANK DOWER STREET JOIN MAIN STREET JOIN R56 PASS THE MAXIMUM PRISION TO GOGELA TAXI RANK AND ON RETURN SAME ROUTE TO KOKSTAD.
	FROM KOKSTAD TAXI RANK DOWER STREET JOIN MAIN STREET TO HOPE STREET TO R56 TO PAKKIES TAXI RANK AND ON RETURN SAME ROUTE TO KOKSTAD.KOKSTAD - NTSIKENI.
	FROM KOKSTAD TAXI RANK DOWER STREET JOIN HOPE STREET TO R56 TO NTSIKENI TAXI RANK AND RETURN ALONG THE SAME ROUTE TO KOKSTAD.
12.17	22024E22024E00052958 - KOKSTAD TO PAKKIES FROM KOKSTAD TAXI RANK DOWER STREET JOIN MAIN STREET TO HOPE STREET TO R56 TO PAKKIES TAXI RANK AND ON RETURN SAME ROUTE TO KOKSTAD.
12.18	22024E22024E00052960 - KOKSTAD TO NTSIKENI.
	FROM KOKSTAD TAXI RANK DOWER STREET JOIN HOPE STREET TO R56 TO NTSIKENI TAXI RANK RETURN ALONG THE SAME ROUTE TO KOKSTAD.
12.19	22024E22024E00052962 - KOKSTAD TO UMZIMKULU FROM DOWER STREET (KOKSTAD TAXI RANK)MAIN STREET,GROOM STREET HOPE STREET JOIN R56 TO UMZIMKULU TAXI RANK AND BACK SAME ROUTE TO KOKSTAD.
12.20	22024E22024E00052963 - CHARTER SERVICE FROM KOKSTAD TAXI RANK TO POINT WITHIN THE PROVINCE OF KZN ONLY. NO PICKING UP OR SETTING DOWN OF PASSENGERS EN ROUTE.
12.21	22024E22024E00127316 - KOKSTAD TO MOUNT FLETCHER FROM DOWER STREET, MAIN STREET, JOIN BARKER STREET, JOIN HOPE STREET, TURN TO R56, DROP OFF PASSWNGERS AND PASS CERDAVILLE R56 TO MAIN STREET, DROP OFF PASSENGERS AND PASS STATION ROAD IN MATATIELE, JOIN MAIN STREET TO R56 TO MAIN STREET IN MOUNT FLETCHER AND BACK SAME ROUTE TO KOKSTAD.
12.22	22024E22024E00127317 - KOKSTAD TO CEDARVILLE FROM DOWER STREET, JOIN MAIN STREET, JOIN BARKER STREET, JOIN HOPE STREET, TURN TO R56 TO CEDARVILLE R56 TO MAIN STREET TAXI AND BACK SAME ROUTE TO KOKSTAD.
12.23	22024E22024E00127322 - KOKSTAD TO MT FRERE FROM DOWER STREET, MAIN STREET, TURN TO GROOM STREET, JOIN HOPE STREET.REJOIN R56 TO N2, DROP PASSENGERS AND PASS PAKADE STATION N2 TO MT AYLIFF, JOIN R56 TO MT FRERE TAXI RANK AND BACK SAME ROUTE TO KOKSTAD.
12.24	22024E22024E00127427 - KOKSTAD TO SWARTBERG FROM DOWER STREET, MAIN STREET, JOIN R394, DROP OFF PASSENGERS AND PASS R617, DROP OFF PASSENGERS AND PASS FRANKLIN TO SWARTBERG TAXI RANK AND BACK SAME ROUTE TO KOKSTAD.
12.25	22024E22024E00127428 - KOKSTAD TO TIGER HOEK FROM DOWER STREET, MAIN STREET JOIN GROOM STREET, JOIN HOPE STREET TO R56 TURN LEFT TO SINGISI ROAD, DROP OFF PASSENGERS AND PASS NGWINJINI TO TIGERHOEK TAXI RANK AND BACK SAME ROUTE TO KOKSTAD.
12.26	22024E22024E00127431 - KOKSTAD TO NGWINJINI FROM DOWER STREET, MAIN STREET, REJOIN HOPE STREET TO R56, TURN LEFT TO SINGISI ROAD TO NGWINJINI TAXI RANK AND BACK SAME ROUTE TO KOKSTAD.
12.27	22024E22026D10127323 - 26. KOKSTAD TO HARDING
	FROM DOWER STREET, MAIN STREET, TURN TO GROOM STREET, JOIN HOPE STREET, REJOIN R56 PASS STAFFORD'S POST, JOIN N2 TO HARDING RANK IN MAIN STREET AND ON RETURN SAME ROUTE TO KOKSTAD.
12.28	22024E22065P10052946 - 8.KOKSTAD TO HAMMERSDALE.
	FROM DOWER STREET (KOKSTAD TAXI RANK) ALONG MAIN STREET JOIN GROOM STREET AND JOIN HOPE STREET REJOIN R56 TO UMZIMKULU DROP AND PASS IXOPO, RICHMOND, THORNVILLE, JOIN UMLAAS ROAD TO N3 JOIN R103 TO NTSIMBINI ROAD TO GEORGEDALE/ OLD MAIN ROAD MEYIWA ROAD TO MCOYI RANK IN MPUMALANGA IN HAMMARSDALE AND ON RETURN SAME ROUTE TO KOKSTAD.
12.29	22024E22067A10127324 - KOKSTAD TO PORT SHEPSTONE FROM DOWER STREET, MAIN STREET, TURN TO GROOM STREET, JOIN HOPE STREET, REJOIN R56, PASS STAFFORD'S POST, JOIN N2, DROP OFF PASSENGERS AND PASS HARDING, PASS IZINGOLWENI TO MARBURG TO POST SHEPSTONE AND BACK SAME ROUTE TO KOKSTAD.
12.30	22024E31001F10052940 - 3.KOKSTAD TO BIZANA FROM DOWER STREET (KOKSTAD TAXI RANK) JOIN MAIN STREET, TURN TO GROOM STREET, JOIN HOPE STREET, REJOIN R56 TO N2 DROP AND PASS R61 PAKADE STATION TURN MAGUSHENI R61 TO BIZANA TAXI RANK IN MAIN STREET AND ON RETURN SAME ROUTE TO KOKSTAD.
12.31	22024E3203JI10127314 - KOKSTAD TO FLAGSTAFF FROM DOWER STREET, MAIN STREET,TO GROOM STREET JOIN HOPE STREET, REJOIN R56 TO N2, DROP OFF PASSENGERS AND PASS R61 PAKADE STATION JOIN R61, PASS MAGUSHENI TO FLAGSTAFF TAXI RANK AND BACK SAME ROUTE TO KOKSTAD.
12.32	22024E7204W610052954 - KOKSTAD TO WELKOM FROM DOWER STREET (KOKSTAD TAXI RANK) INTO MAIN STREET JOIN R394 DROP AND PASS FRANKLIN TO SWARTBURG, JOIN R617 VIA UNDERBURG, BULWER, BISTON, MPOPHOMENI JOIN N3 AT HOWICK DROP AND MOOI RIVER, ESTCOURT TO HARRISMITH JOIN N5 DROP AND PASS BETHLEHEM, SENEKAL TO R70 DROP AND PASS VENTERSBURG HENNEMMAN TO THABONG MOTHUSI TAXI RANK IN WELKOM IN THE FREE STATE PROVINCE AND ON RETURN USE THE SAME ROUTE TO KOKSTAD IN REVERSE.



## GAZETTE LGKZNG43-2023-JAN

12.33	2206WA2206WA00053271 - THEMBENI TO ISITHEBE FROM THEMBENI TAXI RANK PICK UP PASSENGERS AND PROCEED TO GRAVEL ROAD PICKING UP AND DROPPING PASSENGERS AT NGUBANDE, NSIMBINI, TSHENI, SINETHEMBA, MAPHATHA STORE, EZIHLABATHINI, MBOKAZI AND EPOSINI, TURN LEFT INTO NEMBE ROAD AND KWA-MANQELE AND FOLLOW THE SAME AS ON ROUTE NO.3, DROP-OFF PASSENGERS AT ISITHEBE DIRECT AND RETURN, ALTERNATIVELY, PICK UP PASSENGERS AT NSIMBINI, NGUBANDE, CORNER HOUSE, THEMBENI, MAGWAZA AND TURN RIGHT TO NDULINDE GRAVEL ROAD AND RIGHT ON MAIN ROAD P459 DROP-OFF AND PICK-UP PASSENGERS AT ISITHEBE DIRECT AND RETURN
12.34	KZPRERC2770668 - KOKSTAD TO EXTENSION 7 FROM KOKSTAD TAXI RANK IN DOWER STREET, TURN LEFT INTO MAIN STREET, LEFT INTO BARKER STREET, TURN RIGHT INTO HOPE STREET, TURN LEFT INTO WYLDE ROAD INTO ELLIOT STREET TO THE HOSPITAL, TURN LEFT TO RS6 TOWARDS BONGWENI CMAX PRISON, BACK IN TO RS6 TURN LEFT INTO ELLIOT STREET JOIN STRACHAN STREET, THEN TURN LEFT TO JOIN HOPE STREET, TURN LEFT TO EXTENSION 7 AND JOIN MT CURRIE DRIVE AND RETURN TO KOKSTAD TAXI RANK.
12.35	KZPRERC2770717 - KOKSTAD TO SHAYAMOYA FROM KOKSTAD TAXI RANK IN DOWER STREET, TURN LEFT INTO MAIN STREET TURN LEFT TO BARKER STREET, JOIN HOPE STREET, TURN LEFT INTO AVENUE STREET TURN LEFT TO MURRAY STREET INTO MT CURRIE ROAD TURN LEFT TO NKOSI ALBERT LUTHULI ROAD JOIN JOE SLOVO, TURN RIGHT TO ROBERT SOBUKWE ROAD TURN RIGHT TO SOLOMON MAHLANGU ROAD TURN LEFT TO STEVE BIKO ROAD, TURN RIGHT TO CHRIS HANI JOIN THABO MBEKI ROAD, TURN RIGHT JOIN CHRIS HANI STREET AND TURN LEFT JOIN R617, JOIN HOPE STREET BACK TO KOKSTAD TAXI RANK.
12.36	KZPRERC2770766 - KOKSTAD TO KRANSDRAAI FROM KOKSTAD TAXI RANK IN DOWER STREET, MAIN STREET , JOIN HOPE STREET, R617 PROCEED AND TURN RIGHT INTO D609, TURN LEFT INTO D631, TURN RIGHT INTO D644 (KRANSDRAAI) AND RETURN TO KOKSTAD TAXI RANK.
12.37	KZPRERC2770815 - KOKSTAD TO WYNSBURG FROM KOKSTAD TAXI RANK IN DOWER STREET, MAIN STREET, JOIN HOPE STREET, R617 PROCEED AND TURN RIGHT TO D609 TURN RIGHT INTO D662 TO WYNSBURG AND RETURN TO KOKSTAD TAXI RANK.
12.38	KZPRERC2770864 - KOKSTAD TO MAKHOBA FROM KOKSTAD TAXI RANK IN DOWER STREET, MAIN STREET JOIN HOPE STREET, R617 PROCEED AND TURN LEFT INTO P604 TO MAKHOBA AND RETURN TO KOKSTAD TAXI RANK.
12.39	KZPRERC2770913 - KOKSTAD TO MARAISKOP FROM KOKSTAD TAXI RANK IN DOWER STREET, MAIN STREET JOIN HOPE STREET, R617 PROCEED AND TURN LEFT INTO P604 TO MARIASKOP AND RETURN TO KOKSTAD TAXI RANK.
12.40	KZPRERC2770962 - KOKSTAD TO HORSE-SHOE LOCATION FROM DOWER TAXI RANK, TURN RIGHT INTO NQUBELA ROAD AND PROCEED TO HORSE-SHOE TAXI RANK AND RETURN.

3)



### GAZETTE

LGKZNG43-2023-JAN

**REGION: ALL** 

Application Number: APP0149140 1)

> Applicant: TS GETSEMANE ID NO. 6806115452082

Association: BESTER TAXI ASSOCIATION

Existing Licence Holder: SM MHLUNGU 5)

ID NO. 7808015847089

Gazette Number: LGKZNG43-2023-JAN 2)

4) Applicant Address: 34 KARANTEEN GARDENS NEWLANDS EAST **DURBAN** 4037

**Existing Licence Holder Address:** 6) 141 BOWOOD CRESCENT CATO MANOR

**KWAZULU NATAL** 

Type of application: RENEWAL AND NORMAL TRANSFER 7)

Vehicle Type: MINIBUS

8) Operating Licence Number: LGKZN1403001789

10) 1 X 12 (SEATED) + 0 (STANDING)

Region: GREATER NORTH 11)

12.1 2206UG2206LS00055102 - BESTER TO INNERCIRCLE

**INNERCIRCLE - AREA 3** 

FROM BESTERS TAXI RANK, CORNER OF NTUZUMA ACCESS ROAD AND M25, TO NTUZUMA ACCESS ROAD, LEFT INTO BUNGEZI ROAD, RIGHT INTO NTETHE ROAD, RIGHT INTO LWEMBU ROAD, INTO THANGO ROAD, INTO VILAKAZI ROAD, LEFT INTO MZOMUSHA ROAD, RIGHT INTO NTUZUMA ACCESS ROAD AND PROCEED TO BESTERS TAXI RANK.

INNER CIRCLE - AREA 4 - OVERSPILL AREA

FROM BESTERS TAXI RANK, CORNER OF NTUZUMA ACCESS ROAD AND M25, ALONG NTUZUMA ACCESS ROAD, LEFT AT THE TRAFFIC CIRCLE INTO VEZI ROAD AND PROCEED TO OVERSPILL AREA, RETURN ALONG VEZI ROAD, TURN RIGHT INTO NTUZUMA ACCESS ROAD AND PROCEED TO BESTERS TAXI RANK.

INNERCIRCLE - AREA 1 - MADLALA ROAD

BESTERS RANK CORNER OF NTUZUMA ACCESS ROAD AND M25, NTUZUMA ACCESS ROAD, RIGHT INTO MADLALA STREET, RIGHT INTO (MTHOMBE ROAD AND RETURN INTO ZABALAZA STREET AND RETURN) INTO MADLALA STREET, LEFT INTO NTUZUMA ACCESS ROAD AND PROCEED TO BESTERS TAXI RANK.

12.2

2206UG2206LS00055098 - BESTER TO DURBAN
BESTERS RANK, CORNER OF NTUZUMA ACCESS ROAD AND M25, M25, R102 (NORTH COAST ROAD), CONNAUGHT BRIDGE, UMGENI ROAD, SOLDIER'S
WAY TAXI RANK, ALTERNATIVELY, RIGHT INTO LEOPOLD STREET, RIGHT INTO WARWICK AVENUE AND PROCEED TURNING LEFT INTO ETNA LANE TO
THE TAXI RANK ON ETNA LANE.

FROM ETNA LANE TAXI RANK (421), LEFT INTO WARWICK AVENUE, RIGHT INTO ALICE STREET, LEFT INTO ALBERT STREET, INTO UMGENI ROAD, INTO NORTH COAST ROAD, INTO KWAMASHU HIGHWAY (M25), RIGHT INTO NTUZUMA ACCESS ROAD AND PROCEED TO BESTERS TAXI RANK, RANK 403.

FROM ETNA LANE TAXI RANK (421), LEFT INTO WARWICK AVENUE, RIGHT INTO ALICE STREET, RIGHT INTO MARKET ROAD, RIGHT INTO LEOPOLD STREET, INTO CANONGATE ROAD, INTO THE N3, SPAGHETTI JUNCTION, N2 NORTH, KWAMASHU HIGHWAY (M25), RIGHT INTO NTUZUMA ACCESS ROAD TO BESTERS TAXI RANK, RANK 403.

FROM ETNA LANE TAXI RANK, RANK 421, LEFT INTO WARWICK AVENUE, RIGHT INTO ALICE STREET, LEFT INTO ALBERT STREET, INTO UMGENI ROAD, SOLDIERS WAY, INTO FIELD STREET, LEFT INTO LEOPOLD STREET, INTO CANNOGATE ROAD, INTO N3 AND PROCEED AS PER SECOND

2206UG2206US00055099 - BESTERS TO DURBAN VIA SPRINGFIELD PARK, RANK 370 TO BANK 421 12.3

2200002200150099 - BESTERS TO BURDAN VIA SFRINGFIELD FARK, RAINK 421
FROM BESTERS TAXI RANK, (RANK NO.403), CORNER OF NTUZUMA ACCESS ROAD AND M25 (KWAMASHU HIGHWAY), ALONG THE M25, RIGHT INTO
THE OFF-RAMP TO INANDA ROAD (M21), LEFT INTO INANDA ROAD, INTO SEA COW LAKE ROAD, RIGHT INTO NORTH COAST ROAD, INTO UMGENI
ROAD, INTO SOLDIER'S WAY AND PROCEED TO RANK NO.370 ON SOLDIER'S WAY.

NO PICKING UP PASSENGERS ON UMGENI ROAD (M19) AND INANDA ROAD (M21). ALTERNATIVELY

UMGENI ROAD, RIGHT INTO LEOPOLD STREET, RIGHT INTO WARWICK AVENUE AND PROCEED TURNING LEFT TO ETNA LANE TAXI RANK, RANK

12.4 2206UG2206LS00055101 - BESTER TO RANK 421 VIA PHOENIX INDUSTRIAL PARK

FROM BESTERS TAXI RANK (RANK NO.403), CORNER OF NTUZUMA ACCESS ROAD AND M25 (KWAMASHU HIGHWAY), INTO INDUSTRIAL PARK ROAD, RIGHT INTO ABERDARE DRIVE INTO HUNSLET DRIVE TO JUNCTION WITH M25, M25 BECOMING R102 AND PROCEED ALONG THE SAME ROUTE AS SET OUT IN ROUTE 1 ABOVE AND RETURN AS PER ALTERNATIVES 1, 2 AND 3 ABOVE.

12.5

2206UG2206MY00181470 - BESTER TO NTUZUMA - BRIDGE CITY INTERMODAL FACILITY FROM BESTER TAXI RANK LEFT TO NTUZUMA ACCESS ROAD LEFT TO RAILWAY ROAD PROCEED TO BRIDGE CITY INTERMODAL FACILITY.

2206UG2206LS00055100 - BESTERS TO RANK 421 VIA M19, UMGENI ROAD AND POINT ROAD. 12.6

FROM BESTERS TAXI RANK (RANK NO.403), CORNER OF NTUZUMA ACCESS ROAD AND M25 (KWAMASHU HIGHWAY), TO THE N2, LEFT INTO INANDA ROAD OFF-RAMP, LEFT INTO UMGENI ROAD (M19), ALONG THE M19, LEFT INTO ARGYLE ROAD, RIGHT INTO BRICKHILL ROAD, INTO POINT ROAD, RIGHT INTO BAY TERRACE, RIGHT INTO STANGER STREET, LEFT INTO ORDNANCE ROAD, LEFT INTO SOLDIER'S WAY, RIGHT INTO QUEEN STREET, RIGHT INTO FIELD STREET AND PROCEED TO SOLDIER'S WAY TAXI RANK.

AI TERNATIVEI Y

ORDNANCE ROAD, INTO LEOPOLD STREET, RIGHT INTO WARWICK AVENUE, LEFT INTO ETNA LANE AND PROCEED TO ETNA LANE TAXI RANK, RANK NO.421 AND RETURN AS PER FIRST, SECOND AND THIRD ALTERNATIVES

RESTRICTION: {NO PICKING UP PASSENGERS ON UMGENI ROAD (M19) AND INANDA ROAD (M21).



LGKZNG43-2023-JAN

**REGION: ALL** 

Application Number: APP0149142

3) Applicant: M HLELA ID NO. 7010035550088

Association: POMEROY TAXI ASSOCIATION

Existing Licence Holder: NOT APPLICABLE 5)

**ID NO.** NOT APPLICABLE

Type of application: NEW OPERATING LICENCE 7)

Vehicle Type: MINIBUS 9) Region: UMZINYATHI 11)

**Existing Licence Holder Address:** 6) NOT APPLICABLE

Applicant Address:

**POMEROY** 

8) **Operating Licence Number: NOTAVAILABLE** 

Gazette Number: LGKZNG43-2023-JAN

1 X 15 (SEATED) + 0 (STANDING) 10)

12.1

2001BC11008Z10053076 - APPROVED ROUTES POMEROY TAXI ASSOCIATION POMEROY TO JOHANNESBURG:
ALTERNATIVE 1 FROM: POMEROY TAXI RANK (SHEPSTONE STREET) TURN RIGHT INTO R33 POMEROY FOLLOW R33 TO HELPMEKAAR, FOLLOW R33
TO WILSON STREET, DUNDEE, FROM WILSON ST TURN LEFT INTO VICTORIA STREET (R68), FROM VICTORIA STREET TURN RIGHT INTO KARL
LANDMAN STREET (R68), FROM KARL LANDMAN STREET FOLLOW R68, FROM R68 TURN RIGHT INTO R621, FOLLOW R621 TO HATTINGSPRUIT, FROM
HATTINGSPRUIT FOLLOW R621 TO DANNHAUSER, FROM DANNHAUSER FOLLOW R621 TO N11 TURN RIGHT ONTO N11 FOLLOW N11 TO NEWCASTLE,
FROM NEWCASTLE TURN LEFT ONTO R34 (MEMEL), FOLLOW R34 TO MEMEL, FOLLOW R34 TO VREDE, FOLLOW R34 TO COMELIA (R103), FOLLOW
R103 TO VILLERS, FROM VILLERS TURN RIGHT ONTO N3, FOLLOW N3 TO HEIDELBURG, FOLLOW N3 TO JOHANNESBURG, FROM N3 TURN LEFT ONTO
M2, FROM M2 OFF- RAMP ONTO SIEMERT ROAD (M31), FROM SIMERT ROAD (M31) FOLLOW INTO END STREET, FROM END STREET OFF RAMP ONTO
ANDERSON STREET, FROM ANDERSON STREET TO NUGGET STREET, FROM NUGGET STREET TURN LEFT INTO COMMISSIONER STREET, FROM DEVILLERS
STREET TURN LEFT INTO WANDERERS, FROM WANDERERS TURN LEFT INTO NOORD STREET JOHANNESBURG RAILWAY STATION TAXI RANK.

2)

4)

RETURN, POMEROY TO JOHANNESBURG

RETURN. POMEROY TO JOHANNESBURG.
ALTERNATIVE 2 FROM POMEROY TAXI RANK (SHEPSTONE STREET) TURN RIGHT INTO R33 POMEROY, FOLLOW R33 TO HELPMEKAAR, FOLLOW R33
TO WILSON STREET, DUNDEE, FROM WILSON STREET TURN LEFT INTO VICTORIA STREET (R68), FROM VICTORIA STREET TURN RIGHT INTO KARL
LANDMAN STREET (R68), FROM KARL LANDMAN STREET FOLLOW R68, FROM R68 TURN RIGHT INTO R621 FOLLOW R621 TO HATTINGSPRUIT, FROM
HATTINGSPRUIT FOLLOW R621 TO DANNHAUSER, FROM DANNHAUSER FOLLOW R621 TO N11, TURN RIGHT N11, FOLLOW N117O NEWCASTLE
BYPASS, FROM NEWCASTLE BYPASS FOLLOW N11 TO VOLKSRUS (LAINGSNEK STREET), FROM LAINGSNEK STREET TURN LEFT INTO JOUBERT
STREET, FROM JOUBERT STREET TURN RIGHT INTO DAN PIENAAR STREET (R543), FROM DAN PIENAAR STREET TURN RIGHT ONTO R23 FOLLOW R23
TO STANDERTON (BOTHA STREET), FROM BOTHA STREET TURN LEFT INTO LOMBAARD STREET, FROM LOMBAARD STREET TURN LEFT INTO KROG
STREET, FROM KROG STREET EXIT STANDERTON ON R23 FOLLOW R23 PAS GREYLINGSTAD, FOLLOW R23 RS BALFOUR, FOLLOW R23 TO HEILDELBURG, AT HEILDELBURG TURN RIGHT ONTO N3 JOHANNESBURG, FOLLOW N3 TO JOHANNESBURG, FROM N3 TURN LEFT ONTO M2, FROM M2 OFF RAMP ONTO SIEMERT ROAD (M31), FROM SIEMERT ROAD (M31) FOLLOW INTO END STREET

12.2 2001BC2001BC00053078 - POMEROY TO TUGELA FERRY

FROM POMEROY TAXI (SHEPSTONE STREET) TURN LEFT ONTO R33 FOLLOW R33 TO TUGELA FERRY TAXI RANK OFF- LOAD & LOAD AND RETURN

12.3 2001BC2207BP10053084 - POMEROY TO DUNDEE

> FROM POMEROY TAXI RANK (SHEPSTONE STREET) TURN LEFT ONTO R33 FOLLOW R33 TO HELPMEKAAR, FOLLOW R33 TO WILSON STREET, DUNDEE, FROM WILSON STREET (R68) TURN RIGHT INTO VICTORIA STREET (R68), FROM VICTORIA STREET (R68) TURN LEFT INTO TAXI RANK OFF LOCAL AND LOAD AND RETURN.

KZNNRCBC601NS115122 - FROM POMEROY TAXI RANK (SHEPSTONE STREET) TURN LEFT INTO R33, TURN RIGHT P363(EMZWENI) PASS EMSITHA OFF LOAD AND LOAD, ENTANYEZULU OFF LOAD AND LOAD, STRAIGHT TO MACHIJANE ROAD OFF LOAD AND LOAD, MKHAMU OFF LOAD AND LOAD, TURN RIGHT TO KWALIDIMBI OFF LOAD AND LOAD AND RETURN USING THE SAME ROUTE. 12.4

KZNNRCBC601NS115153 - FROM POMEROY TAXI RANK TURN RIGHT INTO R33, FOLLOW R33 PASS BHOVINI TURN LEFT TO P32 OFF LOAD AND LOAD. 12.5 PASS MOZANE OFF LOAD AND LOAD, KWAMAYITHANQAZE OFF LOAD AND LOAD, FOLLOW HELPMEKAAR ROAD (P32) AND TURN LEFT P361 PASS DOUGLUS OFF LOAD AND LOAD, STRAIGHT TO ELENGE OFF LOAD AND LOAD AND RETURN BACK USING THE SAME ROUTE.

12.6

KZNNRCBC601NS115184 - POMEROY TO EMTHALENI FROM POMEROY TAXI RANK TURN LEFT INTO R33, FOLLOW R33 AND TURN LEFT D2287, PASS GORDIN OFF LOAD AND LOAD, GO STRAIGHT WITH D2287 TO STARS OFF LOAD AND LOAD, PASS EMTHALENI OFF LOAD AND LOAD AND RETURN USING THE SAME ROUTE.

KZNNRCBC601NS115215 - FROM POMEROY TAXI RANK TURN LEFT INTO R33, FOLLOW R33, TURN RIGHT INTO P281, FOLLOW P281 PASS ESTHUBINI PICK AND DROP, FOLLOW P281 PASS KWASHANGASE PICK AND DROP, FOLLOW P281 PASS GUNJANE OFF LOAD AND LOAD, FOLLOW P281 PASS KWAMNYOVU PICK AND DROP, PASS EZWENI, PASS KWANOGEJANE, KWAKHATHELA OFF LOAD AND LOAD UP TO EMANGWENI, ESDIBE PICK AND 12.7 DROP AND RETURN USING THE SAME ROUTE.

KZNNRCBC601NS115246 - POMEROY TO EMZENI 12.8

FROM POMEROY TAXI RANK (SHEPSTONE STREET) TURN LEFT INTO R33, FOLLOW R33 THEN TURN RIGHT INTO P281 PASS ESTHUBINI OFFLOAD AND LOAD, FOLLOW P281 TO KWASHANGASE PICK AND DROP, FOLLOW P281 PASS KWAMNYOVU OFFLOAD AND LOAD, PASS EMZWENI PICK AND DROP AND RETURN USING THE SAME ROUTE.

KZNNRCBC601NS115277 - FROM POMEROY TAXI RANK (SHEPSTONE STREET) TURN LEFT INTO R33 FOLLOW R33 TO ROAD FOUR PICK AND DROP, PASS GWAMANDA PICK AND DROP, PASS MAKHANKANE PICK AND DROP, PASS MQAWENI PICK AND DROP, PASS CHWAKA THEN TURN LEFT INTO D1273 FOLLOW D1273 PASS EMBONGOLWENI PICK AND DROP, PASS ESKHALENI PICK AND DROP PASS ESDAKENI PICK AND DROP, PASS KWATHISINI PICK AND DROP, PASS KWATHISINI UP TO KWANOCOMBOSHE PICK AND DROP AND RETURN BACK USING THE SAME ROUTE. 12.9

KZNNRCBC601NS115308 - FROM POMEROY TAXI RANK (SHEPSTONE STREET) TURN LEFT INTO R33 FOLLOW R33 UP TO ROAD FOUR PICK AND DROF 12.10 GWAMANDA PICK AND DROP, PASS MAKHANKANE PICK AND DROP, PASS MQAWENI PICK AND DROP, PASS CHWAKA THEN TURN LEFT INTO D1273 FOLLOW D1273 PASS EMBONGOLWENI PICK AND DROP, PASS ESKHALENI THAN TURN RIGHT TO KWAGXOBANYAWO PICK AND DROP AND RETURN USING THE SAME ROUTE

KZPRERC2802371 - POMEROY TO EMAHLABA
FROM POMEROY TAXI RANK (SHEPSTONE STREET) TURN LEFT INTO R33 FOLLOW R33 TO ROUD FOUR PICK AND DROP TURN LEFT INTO P365
GWAMANDA PICK AND DROP PASS MAKHANKANE THEN TURN LEFT P365 PASS NTILI PICK AND DROP PASS EHAWINI, EMNGENI, EMAZABELA,
EMAHLABA PICK AND DROP AND RETURN BACK USING THE SAME ROUTE.

KZPRERC2802420 - POMEROY TO OTHAME 12.12

FROM POMEROY TAXI RANK (SHEPSTONE STREE) TURN LEFT INTO R33 FOLLOW R33 TO ROAD FOUR PICK AND DROP, FOLLOW GWAMANDA PICK AND DROP, PASS MAKHANKANE PICK AND DROP, PASS MOAWENI PICK AND DROP, PASS CHWAKA THEN TURN LEFT INTO D1273 FOLLOW D1273 PASS EMBONGOLWENI PASS ESIKHALENI PICK AND DROP FOLLOW D1273 THEN TURN RIGHT KWADUMA PICK AND DROP PASS OSIZWENI PICK AND DROP PASS EMAWELE PICK AND DROP UP TO OTHAME PICK AND DROP AND RETURN BACK USING THE SAME ROUTE.



LGKZNG43-2023-JAN

**REGION: ALL** 

12.13 KZPRERC2802469 - POMEROY TO GREYTOWN
FROM GREYTOWN TAXI RANK (SHEPSTONE STREET) TURN LEFT INTO R33 FOLLOW R33 PASS TUGELA FERRY PASS KOPI, PASS KEATES DRIFT,
PASS NGOME AND DROP OFF, FOLLOW R33 THEN TURN RIGHT INTO R74, FOLLOW R74 AND TURN LEFT INTO BELL STREET AND TURN LEFT INTO
SARGEANT STREET UP TO GREYTOWN TAXI RANK DROP OFF AND PICK UP AND RETURN USING THE SAME ROUTE.



LGKZNG43-2023-JAN

1)	Application Number: APP0149144	2)	Gazette Number: LGKZNG43-2023-JAN
3)	Applicant: T MBONGWA	4)	Applicant Address:
,	ID NO. 7202095512088 Association: IXOPO & DISTRICT TAXI ASSOCIATION	•,	P.O.BOX 346 IXOPO
5)	Existing Licence Holder: NOT APPLICABLE ID NO. NOT APPLICABLE	6)	3276  Existing Licence Holder Address:  NOT APPLICABLE
7)	Type of application: NEW OPERATING LICENCE	8)	Operating Licence Number: NOTAVAILABLE
9)	Vehicle Type: MINIBUS	10)	1 X 15 (SEATED) + 0 (STANDING)
11)	Region: HARRY GWALA		
12.1	22069U22068T10051090 - IXOPO TO PIETERMARITZBURG		
	FROM IXOPO RANK, TURN RIGHT INTO P312 ROAD, TURN TO LEFT P5-2 ROA RICHMOND, THORNVILLE INTO ALEXANDER ROAD, PIETERMARITZBURG TUITURN RIGHT INTO LANGALIBALELE (LONGMARKET) STREET, TURN LEFT INT TAXI RANK AND RETURN TO IXOPO USING THE SAME ROUTE.	RN LEFŤ	DURBAN ROAD - CHIEF ALBERT LUTHULI (COMMERCIAL) STREET,
12.2	22069U22069U00051091 - IXOPO TO BLAZIUS STORE		
	FROM IXOPO TAXI RANK, TURN RIGHT INTO P 312, TURN LEFT TO P23–1 PAS DROPPING OF PASSENGERS AND RETURN TO IXOPO TAXI RANK USING THE		
12.3	22069U22069U00051092 - IXOPO TO HIGHFLATS		
	FROM IXOPO TAXI RANK TURN RIGHT INTO P312 ROAD, AFTER 2KM TURN R TURN LEFT INTO THE HIGHFLATS TAXI RANK. PICKING-UP AND DROPPING C SAME ROUTE AS THE FORWARD ROUTE.		
12.4	22069U22069U00051094 - IXOPO TO EMASAMINI		
	FROM IXOPO TAXI RANK RIGHT INTO P312 ROAD 1KM TURN LEFT INTO P23-ROAD P507 INTO P531 TO HELLA ROAD OR D166 SODO STORE OR D232 GOVALONG THE ROUTE. RETURN TO IXOPO USING THE SAME ROUTE		
12.5	22069U22069U00051095 - IXOPO TO HLANGANANI		
	FROM IXOPO TAXI RANK TURN RIGHT INTO P312 ROAD AFTER 1 KM TURN LI HLANGANANI,P507,P114,D295. PICKING AND DROPPING OF PASSENGERS AI		
12.6	22069U22069U00051096 - IXOPO TO LUFAFA		
	FROM IXOPO TAXI RANK TURN RIGHT INTO P23-1 ROAD AFTER 15KM TURN A3391 AND A3390 INTO LUFAFA. PICKING AND DROPPING PASSENGERS ALC	RIGHT I	NTO D64 ROAD AND ALTERNATIVE ROAD INTO LUFAFA A3394, ROUTE. RETURN TO IXOPO IS THE SAME ROUTE.
12.7	22069U22069U00051097 - IXOPO TO MADZIKANE		
	FROM IXOPO TAXI RANK TURN RIGHT INTO P312 ROAD AFTER 1KM TURN LE P122 ROAD AND 6KM INTO P46 ROAD TO P8-3 ROAD TURN LEFT FROM P89 F PASSENGERS), PROCEEDING INTO D141 ROAD TO MADZIKANE LOCATION. F IXOPO USING THE SAME ROUTE AS FORWARD ROUTE.	ROAD IN	TO CREIGHTON VILLAGE (PICKING AND DROPPING OF
12.8	22069U22069U00051098 - IXOPO TO MAHEHLE		
	FROM IXOPO TAXI RANK, TURN RIGHT INTO P312 ROAD AFTER 1KM TURN LI ROAD AFTER ABOUT 8KM ON P122 TURN LEFT INTO D380 ROAD 3KM TURN I PASSENGERS ALONG THE ROUTE. RETURN TO IXOPO USING THE SAME RO	RIGHT IN	D P23?1 ROADAMD AFTER ABOUT 30KM TURN LEFT INTO P122 ITO D724 ROAD TO MAHEHLE. PICKING ND DROPPING OF
12.9	22069U22069U00051099 - IXOPO TO EMAZABEKWENI		
	IXOPO TO EMAZABEKWENI TURN RIGHT INTO P312 ROAD FROM P 312 ROAD ROAD ABOUT 8KM TURN RIGHT INTO A2350 ROAD OR LEFT INTO D960 ROAD IXOPO USING THE SAME ROUTE.		
12.10	22069U22069U00051100 - IXOPO TO NOKWEJA		
	FROM IXOPO TAXI RANK TURN LEFT INTO P312 ROAD TURN INTO P408 ROA 10KM AND TURN LEFT INTO P112 ROAD, PROCEED ABOUT 10KM AND TURN PASSENGERS ALONG THE ROUTE. RETURN TO IXOPO USING THE SAME RO	LEFT IN	
12.11	22069U22069U00051102 - IXOPO TO SANDANEZWE FARM		
	FROM IXOPO TAXI RANK, TURN RIGHT INTO P312 ROAD AND TURN LEFT INT INTO D818 TO SANDANEZWE FARM. NO PICKING AND DROPPING PASSENGE	O P23-1 ERS ALO	ROAD ABOUT 40KM TURN RIGHT INTO D308 AND 5KM TURN LEFT NG THE ROUTE. RETURN TO IXOPO USING THE SAME ROUTE.
12.12	22069U2206A010051101 - IXOPO TO RICHMOND FROM IXOPO TAXI RANK TURN RIGHT INTO P312 AFTER 1KM TURN LEFT INT PROCEED TO SHEPTONE STREET AND NELSON STREET TAXI RANKS. NO PI IXOPO USING THE SAME ROUTE.		
12.13	22069U2206LS10051133 - IXOPO TAXI RANK TO DURBAN.		
	FROM IXOPO RANK, TURN RIGHT INTO P312 ROAD, TURN TO LEFT P5-2 ROA THORNVILLE INTO DURBAN ROAD, INTO N3, PASS TOLLGATE, INTO OLD DU LEFT INTO WEST STREET, LEFT INTO BROOK STREET RANK 68B. OFFLOAD	CH RO	AD, LEFT INTO MARKET STREET, PASS BEREA RAILWAY STATION,
12.14	22069U3202D410051093 - IXOPO TO UMZIMKULU		
	FROM IXOPO TAXI RANK TURN THE LEFT INTO P312 ROAD AFTER 2KM TURN TUN LEFT INTO UMZIMKULU TAXI RANK. PICKING AND DROPPING OF PASSE ROUTE		



## **GAZETTE**

LGKZNG43-2023-JAN

1)	Application Number: APP0149145	2)	Gazette Number: LGKZNG43-2023-JAN
3)	Applicant: EM NGUBANE ID NO. 7902015508088 Association: TUGELA FERRY TAXI ASSOCIATION	4)	Applicant Address: P.O BOX56 TUGELA FERRY 3010
5)	Existing Licence Holder: NOT APPLICABLE ID NO. NOT APPLICABLE	6)	Existing Licence Holder Address: NOT APPLICABLE
7)	Type of application: NEW OPERATING LICENCE	8)	Operating Licence Number: NOTAVAILABLE
9)	Vehicle Type: MINIBUS	10)	1 X 15 (SEATED) + 0 (STANDING)
11)	Region: UMZINYATHI		
12.1	196RCN8500T620 - FROM TUGELA FERRY TAXI RANK, TURN LEFT WITH I MBANGWENI, OPHATE, OPHATE, THEN TURN LEFT WITH P73 TO R74, THI WITH RETIEF, TURN LEFT WITH BELL STREET, TURN RIGHT WITH VOORT WITH PASSENGERS USING THE SAME ROUTE.	EN TURN R	IGHT WITH R74 STRAIGHT TO RETIEF STREET, THEN TURN LEFT
12.2	196RCN8500T636 - FROM TUGELA FERRY TAXI RANK TURN LEFT INTO R STATION, CARRY ON WITH R33 TO WILSON STREET TILL SECOND ROBO TURN LEFT TO DUNDEE TAXI RANK, DROP OFF AND PICK UP AND RETUR	TŚ, TURN L	EFT INTO WILSON STREET, TURN WITH VICTORIA STREET, THEN
12.3	196RCN8500T644 - FROM TUGELA FERRY TAXI RANK TURN LEFT INTO ROPASS MANDLENI, PICK UP AND DROP PASS KWAPARAFFINI STRAIGHT TO		
12.4	196RCN8500T660 - FROM TUGELA FERRY TAXI RANK TURN RIGHT INTO F TURN LEFT WITH P281, PASS GUNJANA PICK AND DROP AT MILWENI ARI ROUTE		
12.5	2202C722068T10052777 - TUGELA FERRY TO PIETERMARITZBURG FROM APPROVED TAXI RANK IN TUGELA FERRY INTO R33 PASS GREYTO PIETERMARITZBURG TAXI RANK, RETURN ALONG FORWARD ROUTE IN F		NEW HANOVER INTO OLD GREYTOWN ROAD INTO
12.6	2202DH1205GJ10052783 - TUGELA FERRY TO JOHANNESBURG: FROM APPROVED RANK IN TUGELA FERRY PASS POMEROY, DUNDEE PA HEIDELBURG INTO N3 PROCEED TO JOHANNESBURG TAXI RANK OFFLO		
12.7	2202DH2202C710052780 - TUGELA FERRY TO GREYTOWN FROM APPROVED TAXI RANK IN TUGELA FERRY INTO R33 ROADS, PASS ROUTE.	KEATES D	RIFT - INTO GREYTOWN TAXI RANK RETURN ALONG THE SAME
12.8	2202DH2202DH00052781 - TUGELA FERRY TO POMEROY FROM APPROVED TAXI RANK IN TUGELA FERRY INTO R33 AND PROCEEI	D TO POME	ROY TAXI RANK, RETURN ALONG THE SAME ROUTE.
12.9	2202DH2206LS10052782 - TUGELA FERRY TO DURBAN FROM APPROVED TAXI RANK IN TUGELA FERRY INTO R33 PASS GREYTO PASSENGERS ONLY AT PINETOWN M13, BACK INTO N3 INTO ALICE STRE IN RESERVE.		



LGKZNG43-2023-JAN

1)	Application Number: APP0149146	2)	Gazette Number: LGKZNG43-2023-JAN
3)	Applicant: SM MGAGA ID NO. 7903305541086 Association: TUGELA FERRY TAXI ASSOCIATION	4)	Applicant Address: P/BAGX 2215 POMEROY 3020
5)	Existing Licence Holder: NOT APPLICABLE ID NO. NOT APPLICABLE	6)	Existing Licence Holder Address: NOT APPLICABLE
7)	Type of application: NEW OPERATING LICENCE	8)	Operating Licence Number: NOTAVAILABLE
9)	Vehicle Type: MINIBUS	10)	1 X 15 (SEATED) + 0 (STANDING)
11)	Region: UMZINYATHI		
12.1	196RCN8500T620 - FROM TUGELA FERRY TAXI RANK, TURN LEFT WITH R33 TO KWA-KOPI, THEN KWAKOPI TURN RIGHT WITH P128 PASS MBANGWENI, OPHATE, OPHATE, THEN TURN LEFT WITH P73 TO R74, THEN TURN RIGHT WITH R74 STRAIGHT TO RETIEF STREET, THEN TURN LEFT WITH RETIEF, TURN LEFT WITH BELL STREET, TURN RIGHT WITH VOORTREKKER STREET TO WEENEN TAXI RANK DROP OFF AND RETURN BACK WITH PASSENGERS USING THE SAME ROUTE.		
12.2	196RCN8500T636 - FROM TUGELA FERRY TAXI RANK TURN LEFT INTO R33, STATION, CARRY ON WITH R33 TO WILSON STREET TILL SECOND ROBOTS TURN LEFT TO DUNDEE TAXI RANK, DROP OFF AND PICK UP AND RETURN	, TURN L	EFT INTO WILSON STREET, TURN WITH VICTORIA STREET, THEN
12.3	196RCN8500T644 - FROM TUGELA FERRY TAXI RANK TURN LEFT INTO R33, PASS MANDLENI, PICK UP AND DROP PASS KWAPARAFFINI STRAIGHT TO I		
12.4	196RCN8500T660 - FROM TUGELA FERRY TAXI RANK TURN RIGHT INTO R3 TURN LEFT WITH P281, PASS GUNJANA PICK AND DROP AT MILWENI AREA ROUTE		
12.5	2202C722068T10052777 - TUGELA FERRY TO PIETERMARITZBURG FROM APPROVED TAXI RANK IN TUGELA FERRY INTO R33 PASS GREYTOW PIETERMARITZBURG TAXI RANK, RETURN ALONG FORWARD ROUTE IN RE		NEW HANOVER INTO OLD GREYTOWN ROAD INTO
12.6	2202DH1205GJ10052783 - TUGELA FERRY TO JOHANNESBURG: FROM APPROVED RANK IN TUGELA FERRY PASS POMEROY,DUNDEE PASS HEIDELBURG INTO N3 PROCEED TO JOHANNESBURG TAXI RANK OFFLOAL		
12.7	2202DH2202DH00052781 - TUGELA FERRY TO POMEROY FROM APPROVED TAXI RANK IN TUGELA FERRY INTO R33 AND PROCEED	ТО РОМЕ	EROY TAXI RANK, RETURN ALONG THE SAME ROUTE.
12.8	2202DH2206LS10052782 - TUGELA FERRY TO DURBAN FROM APPROVED TAXI RANK IN TUGELA FERRY INTO R33 PASS GREYTOW PASSENGERS ONLY AT PINETOWN M13, BACK INTO N3 INTO ALICE STREE' IN RESERVE.		



LGKZNG43-2023-JAN

**REGION: ALL** 

Application Number: APP0149147 1)

3) Applicant: PM MNGADI ID NO. 6205025652081

Association: ESTCOURT DISTRICT TAXI ASSOCIATION

Existing Licence Holder: NOT APPLICABLE 5)

**ID NO.** NOT APPLICABLE

Type of application: NEW OPERATING LICENCE 7)

Vehicle Type: MINIBUS 9)

Region: UTHUKELA 11)

Gazette Number: LGKZNG43-2023-JAN 2)

4) Applicant Address: O BOX 1898 **ESTCOURT** 

**Existing Licence Holder Address:** 6) NOT APPLICABLE

8) **Operating Licence Number: NOTAVAILABLE** 

1 X 15 (SEATED) + 0 (STANDING) 10)

12.1 2202EK2202EN00050211 - WEMBEZI TO ESCOURT

> FROM APPROVED TAXI RANK IN WEMBEZI TO APPROVED TAXI RANK IN ESCOURT AND WEMBEZI RANK, INTO LONGHOMES, MAHHASHINI, KHWEZI, V. Q. DEPO, FIVE ROOM, NKWEZELA, TURN LEFT TO LOCKSLOY, NEWLANDS, LOADING AND OFFLOADING AND TURN INTO C SECTION LOADING AND OFFLOADING TURN RIGHT INTO P29 NTABAMHLOPHE ROAD INTO MARTIN ROAD, HELLET ROAD, CONNOR STREET AND TURN LEFT INTO ALEXANDRA STREET INTO TAXI RANK, OFFLOADING AND LOADING AND RETURN ALONG THE FORWARD ROUTE IN REVERSE.

ALTERNATIVE ROUTE

FROM P29 NTABAMHLOPHE ROAD, INTO HARRY MILLER ROAD, SUBWAY ROAD, ALBERT STREET, PHILLIP STREET, AND TURN RIGHT INTO ALEXANDRA STREET INTO TAXI RANK. OFFLOADING, LOADING AND RETURN THE FORWARD ROUTE IN REVERSE.

SETTING DOWN AND PICKING UP PASSENGERS:

1. BACON FACTORY ROAD R103 INTO CONNOR STREET INTO ALEXANDRA STREET INTO TAXI RANK.

- 2. NARROWTEX INTO LOSKOP ROAD.
  3. MASONITE INTO BROOMCLIFFE ROAD.
  4. MASONITE INTO BANK ROAD.

- 5. MOSAIC INTO BANK ROAD.

2202EN2202DR10050199 - HLATHIKHULU TO MOOI RIVER 12.2

> FROM HLATHIKHULU TAXI RANK, INTO P169, PROCEED TO P1-7, INTO K. P. X. 0088 MOOI RIVER TAXI RANK AND RETURN ALONG THE FORWARD ROUTE IN REVERSE.

12.3 2202EN2202EN00050177 - CHARTER: FROM ESTCOURT TAXI RANK TO POINT WITHIN THE PROVINCE KZN ONLY. NO PICKING OR SETTING DOWN OF PASSENGERS EN ROUTE.

12.4

2202EN2202EN00050181 - CORNFIELDS TO ESCOURT FROM APPROVED TAXI RANK IN CORNFIELDS ALONG D489 LEFT INTO R74, LEFT INTO R103, INTO LORNE STREET, INTO HARDING STREET, INTO ALEXANDRA STREET TO APPROVED TAXI RANK IN ALEXANDRA STREET AND RETURN ALONG THE FORWARD ROUTE IN REVERSE (SUBJECT TO RESTRICTION NUMBER 5, PICKING UP AND SETTING DOWN ENROUTE).

ALTERNATIVE ROUTE

FROM APPROVED TAXI RANK IN FRERE, TURN RIGHT INTO R103, INTO LORNE STREET, INTO HARDING STREET, TURN INTO ALEXANDRA STREET INTO APPROVED TAXI RANK IN ALEXANDRA STREET AND RETURN ALONG FORWARD ROUTE IN REVERSE.
SETTING DOWN AND PICKING UP PASSENGERS.

- 1. BACON FACTORY ROAD R103 INTO CONNOR STREET INTO ALEXANDRA STREET INTO TAXI RANK. 2. NARROWTEX INTO LOSKOP ROAD.
- 3. MASONITE INTO BROOMCLIFFE ROAD.
- MASONITE INTO BANK ROAD. 5. MOSAIC INTO BANK ROAD.

12.5

2202EN2002EN20050182 - DUTCH GOODHOME - ESTCOURT
FROM APPROVED TAXI RANK IN D1246, DUTCH GOODHOME TURN RIGHT TO P29 LOADING TOWARDS ESCOURT PASS UMTSHEZI HIGH SCHOOL,
PROCEED ALONG P29 OFFLOADING, PASS SHAYAMOYA, NEWLANDS, LOCKSLOY, WEMBEZI TOWNSHIP ALONG P29 INTO MARTIN ROAD, HELLET
ROAD, RICHMOND ROAD, CONNOR STREET, TURN LEFT TO ALEXANDRA STREET INTO TAXI RANK OFFLOAD AND LOAD AND RETURN ALONG FORWARD ROUTE IN REVERSE.

ALTERNATIVE ROUTE

FROM P29 INTO HARRY MILLER ROAD, ALBERT STREET, INTO PHILLIP STREET AND ALONG ALEXANDRA STREET, INTO TAXI RANK.

2202EN2202EN00050183 - ESTCOURT TO MABHALONINI 12.6

FROM APPROVED TAXI RANK IN MABHALONINI, INTO AND ALONG R103, INTO DRUMMOND ROAD, LEFT INTO ALBERT STREET, RIGHT INTO PHILLIP STREET, INTO ALEXANDRA STREET, INTO ALEXANDRA STREET TAXI RANK AND RETURN ALONG THE FORWARD ROUTE IN REVERSE.

12.7 2202FN2202FN00050184 - FSIGODI WENI TO ESTCOURT

ZZUZZINZZUZZINUUSU 164 - ESIGODLWENI TO STOUDNI FROM APPROVED TAXI RANK IN ESIGODLWENI, INTO R17, INTO AND ALONG R103, INTO LORNE STREET, INTO HARDING STREET, INTO ALEXANDRA STREET, INTO ALEXANDRA TAXI RANK AND RETURN ALONG FORWARD ROUTE IN REVERSE.

12.8 2202EN2202EN00050196 - ESTCOURT - WEENEN

> FROM APPROVED TAXI RANK IN ESCOURT, ALEXANDRA STREET TO HARDING STREET, RIGHT INTO ALBERT STREET, INTO DRUMMOND STREET, INTO R103 TURN RIGHT INTO R74 (WEENEN), ENTER WEENEN INTO ADRIES PRETORIOUS STREET, INTO BELL STREET, JOIN VALLEY STREET, ENTER TAXI RANK OFFLOADING, LOADING AND RETURN ALONG FORWARD ROUTE ON REVERSE.



LGKZNG43-2023-JAN

**REGION: ALL** 

#### 12.9 2202EN2202EN00050197 - GCINUSIZI TO ESCOURT

FROM APPROVED TAXI RANK IN KWA-GCINUSIZI TURN RIGHT INTO P29. LOADING AND OFFLOADING TOWARDS ESCOURT PASS MTSHEZI HIGH SCHOOL, PROCEED ALONG P29 INTO MARTIN ROAD, INTO HELLET ROAD, INTO CONNOR STREET, LEFT INTO ALEXANDRA STREET, INTO TAXI RANK AND RETURN ALONG THE FORWARD ROUTE IN REVERSE.

FROM P29 LEFT INTO HARRY MILLER ROAD, RIGHT INTO SUBWAY ROAD, RIGHT INTO ALBERT STREET, LEFT INTO PHILLIP STREET INTO ALEXANDRA STREET TAXI RANK AND RETURN ALONG FORWARD ROTE IN REVERSE

SETTING DOWN AND PICKING UP PASSENGERS:

- 1. BACON FACTORY ROAD R103 INTO CONNOR STREET INTO ALEXANDRA STREET INTO TAXI RANK.
- 2. NARROWTEX INTO LOSKOP ROAD
- 3. MASONITE INTO BROOMCLIFFE ROAD; 4. MOSAIC INTO BANK ROAD.

#### 2202FN2202FN00050198 - HLATHIKHULU TO ESCOURT 12.10

FROM APPROVED TAXI RANK IN HLATHIKHULU INTO C1326, INTO P391, ALONG D1240, PROCEED ALONG P28-9 VIA NHLALAKAHLE NTABAMHLOPHE POLICE STATION, TURN TO P29 LOADING ALONG THE ROUTE UP DUTCH GOODHOME, OFFLOADING ONLY ALONG P29 INTO MARTIN ROAD, HELLET ROAD, RICHMOND ROAD, CONNOR STREET, TURN LET INTO ALEXANDRA STREET INTO TAXI RANK ESCOURT AND RETURN ALONG FORWARD ROUTE IN REVERSE

FROM APPROVED TAXI RANK IN HLATHIKHULU P170, INTO R103, INTO DRUMMOND ROAD, INTO ALBERT STREET INTO HARDING STREET, INTO ALEXANDRA STREET RANK ESCOURT, DIRECT AND RETURN .

FROM APPROVED TAXI RANK IN HLATHIKHULU P171 INTO R103, INTO P29, HARRY MILLER ROAD, SUBWAY ROAD, ALBERT STREET, PHILLIP STREET, ALONG ALEXANDRA STREET INTO TAXI RANK ESCOURT AND RETURN.

OTTOM APPROVED TAXI RANK IN HLATHIKHULU INTO P28 JOIN P379, PASSING KWADLAMINI, KWANDABA, JOIN P29, PROCEED TO HARRY MILLER ROAD, SUBWAY ROAD, INTO ALBERT STREET, PHILLIP STREET, ALEXANDRA STREET, INTO TAXI RANK ESCOURT. OFFLOADING, LOADING AND RETURN

### SETTING DOWN AND PICKING UP PASSENGERS:

- BACON FACTORY ROAD R103 INTO CONNOR STREET INTO ALEXANDRA STREET INTO TAXI RANK.
- NARROWTEX INTO LOSKOP ROAD;
  MASONITE INTO BROOMCLIFFE ROAD;
  MASONITE INTO BANK ROAD; AND
- 5. MOSAIC INTO BANK ROAD.

#### 12.11 2202EN2202EN00050201 - ESCOURT HOSTEL TO ESCOURT

FROM ESCOURT TAXI RANK INTO ALEXANDRA STREET, RIGHT INTO HARDING STREET, LEFT INTO ALBERT STREET, INTO EXTENSION ROAD, INTO DRUMMOND ROAD, LEFT INTO LORNE STREET, INTO R103, LEFT INTO KEMPS ROAD AND PROCEED TO THE HOSTEL TAXI RANK AND RETURN ALONG THE FORWARD ROUTE IN REVERSE

### 12.12

2202EN2202EN00050203 - ESTCOURT TO KWA-DLAMINI FROM APPROVED TAXI RANK IN KWA-DLAMINI INTO P379 LOADING AND OFFLOADING INTO EMTSHEZI HIGH SCHOOL AND TURN RIGHT INTO P29 NTABAMHLOPHE ROAD, OFFLOADING ONLY, PASS SHAYAMOYA, NEWLANDS, LOCKSLOY AND WEMBEZI, INTO MARTIN ROAD, HELLET ROAD, RICHMOND ROAD, CONNOR STREET, TURN LEFT INTO ALEXANDRA STREET INTO TAXI RANK AND RETURN THE FORWARD ROUTE IN REVERSE.

FROM P29 INTO HARRY MILLER ROAD, SUBWAY ROAD, ALBERT STREET, PHILLIP STREET, ALONG ALEXANDRA STREET INTO TAXI RANK

FROM P29 INTO HARRY MILLER ROAD, SUBWAY ROAD, ALBERT STREET, PHILLIP STREET, ALONG ALEXANDRA STREET INTO TAXI RANK OFFLOADING, LOADING AND RETURN.

### 2202EN2202EN00050204 - MHUBHENI TO ESTCOURT 12.13

22/02/EN/20/2EN/20/2042- MHUBBHENI TO ESTOUDHI FROM MHUBHENI TAXI RANK INTO D1381 LOADING AND OFFLOADING ALONG THE WAY. PASS GREYSTONE, HILTON FARM, WEMBEZI OFFLOADING AND TURN RIGHT INTO P29 NTABAMHLOPHE ROAD, OFFLOADING, INTO MARTIN ROAD, HELLET ROAD, RICHMOND ROAD, CONNOR STREET, AND TURN LEFT INTO ALEXANDRA STREET INTO TAXI RANK AND RETURN ALONG THE FORWARD ROUTE IN REVERSE. FROM MHUBHENI ALONG P17, DALTON, LOADING AND OFFLOADING ALONG THE WAY, PASS GREYSTONE, BLUE HAZE, INTO P29 NTABAMHLOPHE

ROAD, INTO MARTIN ROAD, HELLET ROAD, CONNOR STREET, AND TURN LEFT INTO ALEXANDRA STREET, INTO TAXI RANK, OFFLOADING, LOADING AND RETURN.

FROM P29 INTO HARRY MILLER ROAD, RIGHT INTO SUBWAY ROAD, RIGHT INTO ALBERT STREET, LEFT INTO PHILLIP STREET, INTO ALEXANDRA STREET, INTO THE TAXI RANK AND RETURN.

FROM P29. INTO HARY MILLER ROAD, INTO SUBWAY ROAD,INTO ALBERT STREET INTO PHILLIPS STREET INTO ALEXANDRA STREET INTO TAXI RANK

### 12.14 2202EN2202EN00050205 - MDWEBU TO ESCOURT

FROM APPROVED TAXI RANK IN NDWEBU INTO AND ALONG D1382, LEFT INTO P29, PASS EMTSHEZI HIGH SCHOOL, SHAYAMOYA, NEWLANDS, LOCHSLOY, WEMBEZI, INTO MARTIN ROAD, HELLET ROAD, RICHMOND ROAD, CONNOR STREET, LEFT INTO ALEXANDRA STREET, INTO TAXI RANK AND RETURN ALONG THE FORWARD IN REVERSE.

#### 12.15 2202EN2202EN00050206 - PHAPHAKHULU TO ESCOURT

FROM APPROVED TAXI RANK IN PHAPHAKHULU, INTO SAGITTARIUS AVENUE, PHAPHAKHULU INTO R74, WEENEN ROAD AND LEFT TO ESIGODLWENI, LOADING AND OFFLOADING AND TURN RIGHT INTO R74, INTO R103, INTO LORNE STREET, INTO HARDING STREET AND TURN RIGHT INTO ALEXANDRA STREET INTO THE TAXI RANK, OFFLOADING, LOADING AND RETURN ALONG THE FORWARD ROUTE IN REVERSE.



LGKZNG43-2023-JAN

**REGION: ALL** 

#### 2202EN2202EN00050207 - SHAYAMOYA TO ESCOURT. 12.16

FROM APPROVED TAXI RANK IN KWA-XABA STORE, INTO BOSHI, INTO SHAYAMOYA A, INTO SHAYAMOYA B , RIGHT INTO P29, NTABAMHLOPHE ROAD, LOADING AND OFFLOADING, PASS SHAYAMOYA, NEWLANDS, LOCHSLOY, WEMBEZI, OFFLOADING ONLY, INTO MARTIN ROAD, INTO HELLET ROAD, RICHMOND ROAD, CONNOR STREET, INTO ALEXANDRA STREET INTO THE TAXI RANK. OFFLOADING, LOADING AND RETURN ALONG THE FORWARD ROUTE IN REVERSE.

FROM P29 INTO HARRY MILLER ROAD, SUBWAY ROAD, ALBERT STREET, ALONG ALEXANDRA STREET INTO THE TAXI RANK AND RETURN ALONG THE FORWARD ROUTE IN REVERSE.

SETTING DOWN AND PICKING UP PASSENGERS:

1.BACON FACTORY ROAD R103 INTO CONNOR STREET INTO ALEXANDRA

STREET INTO TAXI RANK.

2.NARROWTEX INTO LOSKOP ROAD.

3.MASONITE INTO BROOMCLIFFE ROAD.

4.MASONITE INTO BANK ROAD. 5.MOSAIC INTO BANK ROAD.

#### 12 17 2202EN2202EN00050208 - ESTCOURT TO ESTCOURT

ZZUZENIZZUZENIOUSSIZOS - ESTOURT TO ESTOURTI FROM APPROVED TAXI RANK IN MYUNDLWENI KWANDABA, MHLUNGWINI SCHOOL, A 1416, LOADING AND OFFLOADING INTO EMTSHEZI HIGH SCHOOL, INTO P29, NTABAMHLOPHE ROAD, OFFLOADING ONLY PASS SHAYAMOYA, NEWLANDS, LOCKSLOY, WEMBEZI INTO A MARTIN ROAD, HELLET ROAD, RICHMOND ROAD, CONNOR STREET AND TURN LEFT INTO ALEXANDRA STREET INTO THE TAXI RANK, OFFLOADING AND LOADING AND RETURN ALONG THE FORWARD ROUTE IN REVERSE

ALTERNATIVE

INTO HARRY MILLER ROAD, SUBWAY ROAD, ALBERT STREET ALONG ALEXANDRA STREET, INTO THE TAXI RANK, OFFLOADING, LOADING FROM P29 INT AND RETURN.

#### 12.18 2202EN2202EN00050209 - ESCOURT TO EMMAUS

FROM ALEXANDRA STREET TAXI RANK, INTO ALEXANDRA STREET, INTO PHILLIP STREET, INTO ALBERT STREET, INTO LOSKOP ROAD, INTO N3, INTO R74, INTO WINTERTON, LEFT INTO R600, RIGHT INTO LOSKOP ROAD AND PROCEED TO EMMAUS MISSION TAXI RANK AND RETURN ALONG THE FORWARD ROUTE IN REVERSE OR DIRECT ALONG LOSKOP ROAD.

#### 12.19 2202EN2202EN00050210 - SOBABILI TO ESCOURT

FROM APPROVED TAXI RANK IN SOBABILI, INTO AND ALONG D1241, LEFT INTO P29 NTABAMHLOPHE ROAD LOADING AND OFFLOADING. PASS EMTSHEZI HIGH SCHOOL, SHAYAMOYA, NEWLANDS, LOCHSLOY, WEMBEZI INTO MARTIN ROAD, HELLET ROAD, RICHMOND ROAD, CONNOR STREET, TURN LEFT INTO ALEXANDRA STREET INTO THE TAXI RANK AND RETURN ALONG THE FORWARD ROUTE IN REVERSE

### ALTRERANTIVE ROUTE

FROM P29 INTO HARRY MILLER ROAD, SUBWAY ROAD, ALBERT STREET, PHILLIP STREET ALONG ALEXANDRA STREET INTO THE TAXI RANK AND

SETTING DOWN AND PICKING UP PASSENGERS:

1.BACON FACTORY ROAD R103 INTO CONNOR STREET INTO ALEXANDRA STREET INTO TAXI RANK. 2.NARROWTEX INTO LOSKOP ROAD. 3.MASONITE INTO BROOMCLIFFE ROAD. 4.MASONITE INTO BANK ROAD.

### 5.MOSAIC INTO BANK ROAD 2202EN2202EN00050216 - ESTCOURT TO FORDEVILLE. 12.20

FROM ALEXANDRA STREET TAXI RANK, LEFT INTO HARDING STREET, LEFT BOUGINVILLEA AND TURN RIGHT INTO 1ST AVENUE STRAIGHT TO 5TH AVENUE, STRAIGHT TO 8TH AVENUE, LEFT TO 9TH AVENUE, LEFT TO 6TH AVENUE, RIGHT TO 4TH AVENUE, LEFT TO 3RD AVENUE STREET, LEFT INTO HIBISCUS AVENUE RIGHT INTO CARNATION ROAD BACK TO HIBISCUS AVENUES, LEFT INTO CANNA AVENUE, PASS THE FORDEVILLE HALL TO THE RANK, OFFLOAD AND LOAD AND RETURN ALONG THE FORWARD ROUTE IN REVERSE

#### 12.21 2202EN2202EN00050217 - CONDITIONS/RESTRICTIONS

2202EN2202EN00030217 - CONDITIONS/RESTRICTIONS

1. PASSENGERS MAY BE PICKED UP AND / OR SET DOWN ONLY DESIGNATED TAXI RANKS OR TAXI STOPS, WHICH SHALL EXCLUDE BUS STOPS.

2. ON THE INBOUND TRIP TO DURBAN, PIETERMARITZBURG, EMPANGENI, VEREENIGING, VRYHEID, LADYSMITH, QWAQWA, NEWCASTLE, AND JOHANNESBURG NO PASSENGERS MAY BE PICKED UP ENROUTE FROM LEAVING THE MAGISTERIAL OF ESCOURT UNTIL REACHING THE DESTINATION RANK.
3. ON THE RETURN TRIP TO DUNDEE, NO PASSENGERS MAY BE SET DOWN UNTIL REACHING THE MAGISTERIAL DISTRICT OF ESCOURT.

4. ENTRY OR RANKING ON PRIVATE PROPERTY IS NOT PERMITTED WITHOUT THE WRITTEN PERMISSION OF THE LANDLORD, A COPY OF WHICH MUST BE SUPPLIED TO THE BOARD BEFORE UPLIFTING THE OPERATING LICENCE
5. WITHOUT HAVING ENTERED INTO AN AGREEMENT WITH THE OTHER OPERATORS ON A COMMON ROUTE, AS CONTEMPLATED BY SECTION 88 (2)

5. WITHOUT HAVING ENTERED INTO AN AGREEMENT WITH THE OTHER OPERATORS ON A COMMON ROUTE, AS CONTEMPLATED BY SECTION 88 (2) (B) OF ACT 22 OF 2000, PICKING UP OR SETTING DOWN OF PASSENGERS ON SUCH ROUTE IS NOT PERMITTED. A COPY OF SUCH AGREEMENT MUST BE SUPPLIED TO THE BOARD.
6. AT RANKS, WHETHER ON-STREET OR OFF-STREET, ONLY THE TAXIS THAT CAN BE ACCOMMODATED IN THE DEMARCATED AREA MAY OCCUPY THE RANK, EXCESS VEHICLES MUST HOLD ELSEWHERE AT DESIGNATED HOLDING ARREARS.
7. RANK PERMITS OR LETTERS OF AUTHORITY MUST BE PRODUCED WHEN UPLIFTING, IN RESPECT OF ALL RANKS IN MUNICIPAL ARREARS, IN PARTICULAR MAJOR TOWNS AND CITIES AND IN PARTICULAR IN RESPECT OF INTER-PROVINCIAL DESTINATIONS.
8. THE VEHICLE MUST BE COVERED BY MOTOR VEHICLE INSURANCE AS WELL AS PERSONAL LIABILITY INSURANCE.
9. THE ALLOCATION OF ANY ROUTE OR PORTION OF HE ROUTE IS SUBJECT TO THE CONDITION THAT HAS BEEN APPROVED AND ALLOCATED IN GOOD FAITH AND SUCH ROUTE WILL BE INVALID SHOULD IT TRANSPIRE THAT THE ROUTE OR PORTION THEREOF WILL, OR HAS CAUSED CONFLICT DUE TO IT HAVING BEEN APPROVED BASED ON INCORRECT OR FALSE INFORMATION SUPPLIED TO THE BOARD, OR AS A RESULT OF AN ERROR. IN SUICH INSTANCE THE OPERATING LICENCE MUST BE RETURNED TO THE BOARD FOR CORRECTION. SUCH INSTANCE THE OPERATING LICENCE MUST BE RETURNED TO THE BOARD FOR CORRECTION.

### 2202EN2203BL10050215 - ESTCOURT TO ZWELISHA: 12.22

FROM APPROVED TAXI RANK IN ZWELITSHA LOCATION AND TURN LEFT INTO P29 NTABAMHLOPHE ROAD LOADING AND OFFLOADING ALONG THE WAY. UP TO WEMBEZI, PROCEED ALONG P29, INTO MARTIN ROAD, HELLET ROAD, RICHMOND ROAD, CONNOR STREET, TURN INTO ALEXANDRA STREET INTO TAXI RANK AND RETURN ALONG THE FORWARD ROUTE IN REVERSE.

### 12.23

KZPRERC2783310 - ESTCOURT TO THEMBALIHLE (NEW LOCAL ROUTE)
FROM AN APPROVED TAXI RANK IN ESTCOURT, TURN RIGHT TO ALEXANDRA STREET, TURN LEFT TO HARDING STREET JOIN R103, TURN RIGHT TO R74, TURN LEFTTO D489 PROCEED AND TURN LEFT TO THEMBELIHLE RANK NEXT TO THEMBELIHLE PRIMARY SCHOOL, DROP AND PICK PASSENGERS TO ESTCOURT.



LGKZNG43-2023-JAN

**REGION: ALL** 

KZPRERC2796246 - ESTCOURT TO KHWEZI
FROM APPROVED TAXI RANK IN ESTCOURT WITH PASSENGERS TURN RIGHT INTO ALEXANDRA STREET CROSSING ROBOTS TURN RIGHT PATERSON
STREET, LEFT INTO ALBERT STREET DROP/PICK ALONG LEFT LORNE STREET CROSSING THE BRIDGE DROP/PICK PROCEED, TURN LEFT KEMPS
ROAD, PROCEED STRAIGHT THEN RIGHT UNNAMED ROAD TO KHWEZI DROPPING OFF PASSENGERS AND PICKING UP PASSENGERS ALONG ROAD IN
REVERSE ROUTES TO ESTCOURT TAXI RANK.
ALTERNATIVE BACKWARD ROUTE:

ACTERNATIVE DACKWAND ROOTS.
FROM KHWEZI UNNMAED ROOTS. WITH PASSENGERS INTO LEFT KEMPS ROAD, TURN RIGHT R103 CROSSING THE BRIDGE BECOMES LORNE STREET STRAIGHT TILL HARDING STREET LEFT ALBERT STREET RIGHT PHILIP STREET THEN RIGHT INTO APPROVED TAXI RANK IN ESTCOURT DROPPING/PICKING PASSENGERS.



LGKZNG43-2023-JAN

1)	Application Number: APP0149149	2)	Gazette Number: LGKZNG43-2023-JAN
3)	Applicant: EM NGUBANE ID NO. 7902015508088 Association: TUGELA FERRY TAXI ASSOCIATION	4)	Applicant Address: P.O BOX56 TUGELA FERRY 3010
5)	Existing Licence Holder: NOT APPLICABLE ID NO. NOT APPLICABLE	6)	Existing Licence Holder Address: NOT APPLICABLE
7)	Type of application: NEW OPERATING LICENCE	8)	Operating Licence Number: NOTAVAILABLE
9)	Vehicle Type: MINIBUS	10)	1 X 15 (SEATED) + 0 (STANDING)
11)	Region: UMZINYATHI		
12.1	196RCN8500T620 - FROM TUGELA FERRY TAXI RANK, TURN LEFT WITH R33 TO KWA-KOPI, THEN KWAKOPI TURN RIGHT WITH P128 PASS MBANGWENI, OPHATE, OPHATE, THEN TURN LEFT WITH P73 TO R74, THEN TURN RIGHT WITH R74 STRAIGHT TO RETIEF STREET, THEN TURN LEFT WITH RETIEF, TURN LEFT WITH BELL STREET, TURN RIGHT WITH VOORTREKKER STREET TO WEENEN TAXI RANK DROP OFF AND RETURN BACK WITH PASSENGERS USING THE SAME ROUTE.		
12.2	196RCN8500T636 - FROM TUGELA FERRY TAXI RANK TURN LEFT INTO R STATION, CARRY ON WITH R33 TO WILSON STREET TILL SECOND ROBO TURN LEFT TO DUNDEE TAXI RANK, DROP OFF AND PICK UP AND RETUI	TŚ, TURN L	EFT INTO WILSON STREET, TURN WITH VICTORIA STREET, THEN
12.3	196RCN8500T644 - FROM TUGELA FERRY TAXI RANK TURN LEFT INTO R. PASS MANDLENI, PICK UP AND DROP PASS KWAPARAFFINI STRAIGHT T		
12.4	196RCN8500T660 - FROM TUGELA FERRY TAXI RANK TURN RIGHT INTO TURN LEFT WITH P281, PASS GUNJANA PICK AND DROP AT MILWENI AR ROUTE		
12.5	2202C722068T10052777 - TUGELA FERRY TO PIETERMARITZBURG FROM APPROVED TAXI RANK IN TUGELA FERRY INTO R33 PASS GREYTO PIETERMARITZBURG TAXI RANK, RETURN ALONG FORWARD ROUTE IN		NEW HANOVER INTO OLD GREYTOWN ROAD INTO
12.6	2202DH2202C710052780 - TUGELA FERRY TO GREYTOWN FROM APPROVED TAXI RANK IN TUGELA FERRY INTO R33 ROADS, PASS ROUTE.	S KEATES D	RIFT - INTO GREYTOWN TAXI RANK RETURN ALONG THE SAME
12.7	2202DH2202DH00052781 - TUGELA FERRY TO POMEROY FROM APPROVED TAXI RANK IN TUGELA FERRY INTO R33 AND PROCEE	D TO POME	ROY TAXI RANK, RETURN ALONG THE SAME ROUTE.
12.8	2202DH2206LS10052782 - TUGELA FERRY TO DURBAN FROM APPROVED TAXI RANK IN TUGELA FERRY INTO R33 PASS GREYTOWN PASS NEW HANOVER INTO OLD GREYTOWN ROAD INTO N3 DROP OFF PASSENGERS ONLY AT PINETOWN M13, BACK INTO N3 INTO ALICE STREET DROP AND LOAD PASSENGERS, RETURN ALONG THE FORWARD ROUTE IN RESERVE.		



LGKZNG43-2023-JAN

		2)	Gazette Number: LGKZNG43-2023-JAN
3)	Applicant: MN MBONGWA	4)	Applicant Address:
	ID NO. 7601105599086 Association: IXOPO & DISTRICT TAXI ASSOCIATION		P O BOX 346 IXOPO
	ASSOCIATION. INOPORT DISTRICT TRATASSOCIATION		INOFO
			3276
5)	Existing Licence Holder: NOT APPLICABLE  ID NO. NOT APPLICABLE	6)	Existing Licence Holder Address: NOT APPLICABLE
	ID NO. NOT ALL ELONDED		NOT ALL ELOADEE
_	Towns of some Bookley, NEW ODERATING LIGHTING		On south and Linear and North and NOTAYAH ADJ. F.
7)	Type of application: NEW OPERATING LICENCE	8)	Operating Licence Number: NOTAVAILABLE
9)	Vehicle Type: MINIBUS  Pagion: HARRY CWALA	10)	1 X 15 (SEATED) + 0 (STANDING)
11)	Region: HARRY GWALA		
12.1	22069U22068T10051090 - IXOPO TO PIETERMARITZBURG		
	FROM IXOPO RANK, TURN RIGHT INTO P312 ROAD, TURN TO LEFT P5-2 ROARICHMOND, THORNVILLE INTO ALEXANDER ROAD, PIETERMARITZBURG TU TURN RIGHT INTO LANGALIBALELE (LONGMARKET) STREET, TURN LEFT INTAXI RANK AND RETURN TO IXOPO USING THE SAME ROUTE.	RN LEFT	DURBAN ROAD - CHIEF ALBERT LUTHULI (COMMERCIAL) STREET,
12.2	22069U22069U00051091 - IXOPO TO BLAZIUS STORE		
	FROM IXOPO TAXI RANK, TURN RIGHT INTO P 312, TURN LEFT TO P23–1 PA DROPPING OF PASSENGERS AND RETURN TO IXOPO TAXI RANK USING THE		
12.3	22069U22069U00051092 - IXOPO TO HIGHFLATS		
	FROM IXOPO TAXI RANK TURN RIGHT INTO P312 ROAD, AFTER 2KM TURN R TURN LEFT INTO THE HIGHFLATS TAXI RANK. PICKING-UP AND DROPPING O	IGHT IN	TO P 22-2 ROAD TO HIGHFLATS AND ABOUT 25KM FROM IXOPO PASSENGERS ALONG THE ROUTE. RETURN TO IXOPO USING THE
10.4	SAME ROUTE AS THE FORWARD ROUTE.		
12.4	22069U22069U00051094 - IXOPO TO EMASAMINI		
	FROM IXOPO TAXI RANK RIGHT INTO P312 ROAD 1KM TURN LEFT INTO P23- ROAD P507 INTO P531 TO HELLA ROAD OR D166 SODO STORE OR D232 GO' ALONG THE ROUTE. RETURN TO IXOPO USING THE SAME ROUTE		
12.5	22069U22069U00051095 - IXOPO TO HLANGANANI		
	FROM IXOPO TAXI RANK TURN RIGHT INTO P312 ROAD AFTER 1 KM TURN L HLANGANANI,P507,P114,D295. PICKING AND DROPPING OF PASSENGERS AI	EFT INTO	O P23-1 ROAD AND ALTERNATIVE ROAD TO HE ROUTE. RETURN ROUTE TO IXOPO USING THE SAME ROUTE.
12.6	22069U22069U00051096 - IXOPO TO LUFAFA		
	FROM IXOPO TAXI RANK TURN RIGHT INTO P23-1 ROAD AFTER 15KM TURN A3391 AND A3390 INTO LUFAFA. PICKING AND DROPPING PASSENGERS ALC	RIGHT II	NTO D64 ROAD AND ALTERNATIVE ROAD INTO LUFAFA A3394, EROUTE. RETURN TO IXOPO IS THE SAME ROUTE.
12.7	22069U22069U00051097 - IXOPO TO MADZIKANE		
	FROM IXOPO TAXI RANK TURN RIGHT INTO P312 ROAD AFTER 1KM TURN LE P122 ROAD AND 6KM INTO P46 ROAD TO P8-3 ROAD TURN LEFT FROM P89 F PASSENGERS), PROCEEDING INTO D141 ROAD TO MADZIKANE LOCATION. I IXOPO USING THE SAME ROUTE AS FORWARD ROUTE.	ROAD IN	TO CREIGHTON VILLAGE (PICKING AND DROPPING OF
12.8	22069U22069U00051098 - IXOPO TO MAHEHLE		
	FROM IXOPO TAXI RANK, TURN RIGHT INTO P312 ROAD AFTER 1KM TURN L ROAD AFTER ABOUT 8KM ON P122 TURN LEFT INTO D380 ROAD 3KM TURN I PASSENGERS ALONG THE ROUTE. RETURN TO IXOPO USING THE SAME RO	RIGHT IN	
12.9	22069U22069U00051099 - IXOPO TO EMAZABEKWENI	, O I L.	
	IXOPO TO EMAZABEKWENI TURN RIGHT INTO P312 ROAD FROM P 312 ROAD ROAD ABOUT 8KM TURN RIGHT INTO A2350 ROAD OR LEFT INTO D960 ROAD IXOPO USING THE SAME ROUTE.	TURN F D.PICKIN	RIGHT INTO P222 ROAD ABOUT 20KM TURN RIGHT INTO P112 IG AND DROPPING PASSENGERS ALONG THE ROUTE. RETUN TO
12.10	22069U22069U00051100 - IXOPO TO NOKWEJA		
	FROM IXOPO TAXI RANK TURN LEFT INTO P312 ROAD TURN INTO P408 ROA 10KM AND TURN LEFT INTO P112 ROAD, PROCEED ABOUT 10KM AND TURN PASSENGERS ALONG THE ROUTE. RETURN TO IXOPO USING THE SAME RO	LEFT IN	
12.11	22069U22069U00051102 - IXOPO TO SANDANEZWE FARM		
	FROM IXOPO TAXI RANK, TURN RIGHT INTO P312 ROAD AND TURN LEFT INT INTO D818 TO SANDANEZWE FARM. NO PICKING AND DROPPING PASSENG		
12.12	22069U2206A010051101 - IXOPO TO RICHMOND	_, 10 ALO	
	FROM IXOPO TAXI RANK TURN RIGHT INTO P312 AFTER 1KM TURN LEFT INT PROCEED TO SHEPTONE STREET AND NELSON STREET TAXI RANKS. NO PIXOPO USING THE SAME ROUTE.		
12.13	22069U2206LS10051133 - IXOPO TAXI RANK TO DURBAN.		
	FROM IXOPO RANK, TURN RIGHT INTO P312 ROAD, TURN TO LEFT P5-2 ROATHORNVILLE INTO DURBAN ROAD, INTO N3, PASS TOLLGATE, INTO OLD DULEFT INTO WEST STREET, LEFT INTO BROOK STREET RANK 68B. OFFLOAD	TCH ROA	AD, LEFT INTO MARKET STREET, PASS BEREA RAILWAY STATION,
12.14	22069U3202D410051093 - IXOPO TO UMZIMKULU		
	FROM IXOPO TAXI RANK TURN THE LEFT INTO P312 ROAD AFTER 2KM TURI TUN LEFT INTO UMZIMKULU TAXI RANK. PICKING AND DROPPING OF PASSE ROUTE		



LGKZNG43-2023-JAN

1)	Application Number: APP0149152	2)	Gazette Number: LGKZNG43-2023-JAN	
3)	Applicant: PHUNGULA TP	4)	Applicant Address:	
3)	ID NO. 8910135914085	4)	P O BOX 466	
	Association: KRANSKOP TAXI ASSOCIATION		GREYTOWN	
	E		3250	
5)	Existing Licence Holder: NOT APPLICABLE  ID NO. NOT APPLICABLE	6)	Existing Licence Holder Address:  NOT APPLICABLE	
	IS NOT ALL PROPERTY.		NOT / II FEIO/IDEE	
_	T / II II NEW OPERATING LIGHTING		• " I' NOTAVANABIE	
7)	Type of application: NEW OPERATING LICENCE	8)	Operating Licence Number: NOTAVAILABLE	
9)	Vehicle Type: MINIBUS	10)	1 X 15 (SEATED) + 0 (STANDING)	
11)	Region: UMGUNGUNDLOVU			
12.1	2202C722068T10054174 - KRANSKOP TO PIETERMARITZBURG AND RETUR	N		
	FROM KRANSKOP TAXI RANK TURN RIGHT ALWYN STREET AND JOIN MAII			
	R33 TO LEFT MISPAH R33 DELIVER PASSENGERS TO PIETERMARITZBURG PIETERMARITZBURGIN CHURCH STREET AND DELIVER THE PASSENGERS			
12.2	2207KA1205GJ10054181 - KRANSKOP TO JOHANNESBURG AND RETURN.			
	FROM KRANSKOP TAXI RANK JOIN ALWYN STREET AND TURN RIGHT AT N WEENEN, JOIN R104 TO N11, FROM N11 TO N3 AND M1 IN JOHANNESBURG			
	COMMITION INTO WANDERES TAXI AND RETURN.			
12.3	2207KA22027Q10054167 - KRANSKOP TO STANGER AND RETURN.			
	FROM KRANSKOP TAXI RANK TO ALWYN STREET AND TURN TO MAIN ROA			
	STANGER AT STANGER R74 TURN RIGHT KINGSHAKA ROAD AND LEFT LINK ROAD FROM LINK ROAD TURN RIGHT TO BALCOMB STREET AN			
12.4	TO STANGER TAXI RANK AND RETURN.			
12.4 2207KA2202C700054172 - KRANSKOP TO GREYTOWN. FROM KRANSKOP TAXI RANK TURN RIGHT ALWYN STREET, FROM ALWYN STRI MAIN ROAD AND TURN RIGHT R74 STRAIGHT TO GREYTOWN FROM DURBAN STREET TURN LEFT MAIKLAND STREET AND TURN RIGH				
	STREET TO GREYTOWN TAXI RANK AND RETURN.			
12.5	2207KA2206LS10054162 - KRANSKOP TO DURBAN AND RETURN:			
	FROM KRANSKOP TAXI RANK TURN RIGHT TO ALWYN STREET, FROM ALWYN TURN RIGHT TO MAIN ROAD, AND THEN TURN LEFT TO R74 DOWN TO STANGER. FROM STANGER JOIN N2 STRAIGHT TO DURBAN FROM N2 TURN LEFT TO M41 AND TURN LEFT TO M4. JOIN M17 FROM M4 TO UMNGENI			
	ROAD AND TURN RIGHT TO LEOPOLD ROAD FROM THERE TO M13 BEREA			
	NORTH COAST ALICE STREET TO YMCA RANK IN DURBAN AND RETURN.	,		
12.6	2207KA2206WA10054166 - FROM KRANSKOP TO MANDINI AND RETURN			
	FROM KRANSKOP TAXI RANK TO ALWYN STREET FROM ALWYN STREET T			
	R102, FROM R102 TOP P415 AND TURN RIGHT TO P459 AND LEFT MANDIN	TAXI RA	NK AND RETURN.	
12.7	2207KA2207KA00054169 - KRANSKOP TO MAPHUMALO AND RETURN.			
	FROM KRANSKOP TAXI RANK JOIN ALWYN STREET AND RIGHT MAIN ROA			
	DROP RIGHT TO KWAMAPHUMALO. FROM R74 TURN RIGHT D893 TO MAPHUMALO TAXI RANK AND RETURN.			
12.8	2207KA2207KA00054178 - KRANSKOP TO NTUNJAMBALI AND RETURN.			
	FROM KRANSKOP TAXI RANK TURN RIGHT ALWYN STREET TO MAIN ROAD, TURN LEFT TO MAIN ROAD STRAIGHT TO D1338 NTUNJAMBILI RANK PIC			
12.0	AND DROP AND RETURN.			
12.9	2207KA2207KA00054180 - KRANSKOP TO NDONDONDWANE AND RETURN			
	FROM KRANSKOP TAXI RANK TURN RIGHT ALWYN STREET AND THEN TO NDONDONWANE TAXI RANK USING D881 AND RETURN - PICK AND DROP.	MAIN RC	AD , TAKE LEFT FROM ALWYN AND PASS NTUNJAMBILI TO	
12.10	2207KA2207XJ10054164 - KRANSKOP TO EMPANGENI AND RETURN			
	FROM KRANSKOP TAXI RANK TO ALWYN STREET TURN RIGHT TO MAN RO	DAD AND	THEN TURN LEFT TO P74, FROM P74 TURN LEFT AT KWAJIM TO	
	P110, TURN LEFT TO R102, FROM P110 STRAIGHT TO GINGINDLOVU AND LEFT R66 TO RIGHT R102 AGAIN STRAIGHT TO EMPANGENI, AT EMPANGENI			
	RAIL TAXI RANK OFF LOAD AND CONTINUE TO EMPANGENI TOP RANK, FROM EMPAMGENI RAIL TAXI RANK TURN RIGHT TO TANNER ROAD TO MAIN ROAD TO MAXWELL STREET AND THEN TURN LEFT TO BYNNE STREET AND TURN RIGHT TO EMPANGENI TOP RANK AND RETURN.			
	1			



LGKZNG43-2023-JAN

1)	Application Number: APP0149153	2)	Gazette Number: LGKZNG43-2023-JAN	
3)	Applicant: M SOKELA ID NO. 8205075980083 Association: TUGELA FERRY TAXI ASSOCIATION	4)	Applicant Address: P.O BOX 141 TUGELA FERRY 3010	
5)	Existing Licence Holder: NOT APPLICABLE ID NO. NOT APPLICABLE	6)	Existing Licence Holder Address: NOT APPLICABLE	
7)	Type of application: NEW OPERATING LICENCE	8)	Operating Licence Number: NOTAVAILABLE	
9)	Vehicle Type: MINIBUS	10)	1 X 15 (SEATED) + 0 (STANDING)	
11)	Region: UMZINYATHI			
12.1	196RCN8500T620 - FROM TUGELA FERRY TAXI RANK, TURN LEFT WITH R33 TO KWA-KOPI, THEN KWAKOPI TURN RIGHT WITH P128 PASS MBANGWENI, OPHATE, OPHATE, THEN TURN LEFT WITH P73 TO R74, THEN TURN RIGHT WITH R74 STRAIGHT TO RETIEF STREET, THEN TURN LEFT WITH RETIEF, TURN LEFT WITH BELL STREET, TURN RIGHT WITH VOORTREKKER STREET TO WEENEN TAXI RANK DROP OFF AND RETURN BACK WITH PASSENGERS USING THE SAME ROUTE.			
12.2	196RCN8500T636 - FROM TUGELA FERRY TAXI RANK TURN LEFT INTO R33, FOLLOW R33 PASS CWAKA, PASS POMEROY, PASS HELPMEKAAR POLICE STATION, CARRY ON WITH R33 TO WILSON STREET TILL SECOND ROBOTS, TURN LEFT INTO WILSON STREET, TURN WITH VICTORIA STREET, THEN TURN LEFT TO DUNDEE TAXI RANK, DROP OFF AND PICK UP AND RETURN BACK WITH PASSENGERS USING THE SAME ROUTE.			
12.3	196RCN8500T644 - FROM TUGELA FERRY TAXI RANK TURN LEFT INTO R33, FOLLOW R33, TURN RIGHT INTO P1272 PASS SIVIVANENI PICK AND DROP, PASS MANDLENI, PICK UP AND DROP PASS KWAPARAFFINI STRAIGHT TO MANDLENI DROP OFF AND PICK UP AND RETURN USING THE SAME ROUTE			
12.4	196RCN8500T660 - FROM TUGELA FERRY TAXI RANK TURN RIGHT INTO R33 PASS HOSPITAL, PASS NGIDI PICK UP AND DROP OFF PASS CWAKA THEN TURN LEFT WITH P281, PASS GUNJANA PICK AND DROP AT MILWENI AREA OR MZWENI AND RETURN WITH THE PASSENGERS USING THE SAME ROUTE			
12.5	2202C722068T10052777 - TUGELA FERRY TO PIETERMARITZBURG FROM APPROVED TAXI RANK IN TUGELA FERRY INTO R33 PASS GREYTOWN, PASS NEW HANOVER INTO OLD GREYTOWN ROAD INTO PIETERMARITZBURG TAXI RANK, RETURN ALONG FORWARD ROUTE IN REVERSE.			
12.6	2202DH1205GJ10052783 - TUGELA FERRY TO JOHANNESBURG: FROM APPROVED RANK IN TUGELA FERRY PASS POMEROY, DUNDEE PASS NEW CASTLE PASS VOLKSRUST, STANDERTON PASS BALFOUR INTO HEIDELBURG INTO N3 PROCEED TO JOHANNESBURG TAXI RANK OFFLOAD, LOAD AND RETURN ALONG THE FORWARD ROUTE IN RESERVE.			
12.7	2202DH2202C710052780 - TUGELA FERRY TO GREYTOWN FROM APPROVED TAXI RANK IN TUGELA FERRY INTO R33 ROADS, PASS KEATES DRIFT - INTO GREYTOWN TAXI RANK RETURN ALONG THE SAME ROUTE.			
12.8	2202DH2202DH00052781 - TUGELA FERRY TO POMEROY FROM APPROVED TAXI RANK IN TUGELA FERRY INTO R33 AND PROCEED	ТО РОМЕ	POY TAXI RANK, RETURN ALONG THE SAME ROUTE.	
12.9	2202DH2206LS10052782 - TUGELA FERRY TO DURBAN FROM APPROVED TAXI RANK IN TUGELA FERRY INTO R33 PASS GREYTOWN PASS NEW HANOVER INTO OLD GREYTOWN ROAD INTO N3 DROP OFF PASSENGERS ONLY AT PINETOWN M13, BACK INTO N3 INTO ALICE STREET DROP AND LOAD PASSENGERS, RETURN ALONG THE FORWARD ROUTE IN RESERVE.			



LGKZNG43-2023-JAN

1)	Application Number: APP0149155	2)	Gazette Number: LGKZNG43-2023-JAN	
3)	Applicant: FL HLATSHWAYO ID NO. 7909025381083 Association: BERGVILLE TAXI ASSOCIATION	4)	Applicant Address: P O BOX 397 BERGVILLE KWAZULU-NATAL	
5)	Existing Licence Holder: NOT APPLICABLE ID NO. NOT APPLICABLE	6)	3350  Existing Licence Holder Address:  NOT APPLICABLE	
7)	Type of application: NEW OPERATING LICENCE	8)	Operating Licence Number: NOTAVAILABLE	
9)	Vehicle Type: MINIBUS	10)	1 X 15 (SEATED) + 0 (STANDING)	
11)	Region: UTHUKELA			
12.1	2202ER21004R10047651 - BERGVILLE TO DURBAN FROM BERGVILLE TAXI RANK STRAIGHT WITH HIGH STREET, TURN LEFT TO SHARRAT STREET, TURN LEFT TO WEST STREET, TURN LEFT TO P11-1, TURN RIGHT TO N3, TURN LEFT TO HOWICK AVENUE, STRAIGHT TO UNIVERSITY PARK TAXI RANK TO DURBAN AND RETURN ON THE SAME ROUTE.			
12.2	2202ER2202ER00047775 - BERGVILLE TO PIETERMARITZBURG FROM BERGVILLE TAXI RANK STRAIGHT WITH HIGH STREET, TURN RIGHT TO SHARRAT STREET, RIGHT TO SOUTH STREET, TURN LEFT TO P11-1, TURN RIGHT TO N3, TURN LEFT TO CHURCH STREET, TURN LEFT TO PIETERMARITZBURG TAXI RANK.			
12.3	2203BJ2202ER00047603 - MOYENI TO BERGVILLE FROM MOYENI TAXI RANK, STRAIGHT WITH P288, TURN RIGHT TO KINGSWAY, TURN RIGHT TO TATHAM ROAD, TURN LEFT TO BERGVILLE TAXI RANK AND RETURN ON THE SAME ROUTE.			



LGKZNG43-2023-JAN

1)	Application Number: APP0149156	2)	Gazette Number: LGKZNG43-2023-JAN	
3)	Applicant: FL HLATSHWAYO ID NO. 7909025381083 Association: BERGVILLE TAXI ASSOCIATION	4)	Applicant Address: P O BOX 397 BERGVILLE KWAZULU-NATAL	
			3350	
5)	Existing Licence Holder: NOT APPLICABLE ID NO. NOT APPLICABLE	6)	Existing Licence Holder Address: NOT APPLICABLE	
7)	Type of application: NEW OPERATING LICENCE	8)	Operating Licence Number: NOTAVAILABLE	
9)	Vehicle Type: MINIBUS	10)	1 X 15 (SEATED) + 0 (STANDING)	
11)	Region: UTHUKELA			
12.1	2202ER21004R10047651 - BERGVILLE TO DURBAN FROM BERGVILLE TAXI RANK STRAIGHT WITH HIGH STREET, TURN LEFT TO SHARRAT STREET, TURN LEFT TO WEST STREET, TURN LEFT TO P11-1, TURN RIGHT TO N3, TURN LEFT TO HOWICK AVENUE, STRAIGHT TO UNIVERSITY PARK TAXI RANK TO DURBAN AND RETURN ON THE SAME ROUTE.			
12.2	2202ER2202ER00047775 - BERGVILLE TO PIETERMARITZBURG FROM BERGVILLE TAXI RANK STRAIGHT WITH HIGH STREET, TURN RIGHT TO SHARRAT STREET, RIGHT TO SOUTH STREET, TURN LEFT TO P11-1, TURN RIGHT TO N3, TURN LEFT TO CHURCH STREET, TURN LEFT TO PIETERMARITZBURG TAXI RANK.			
12.3	2203BJ2202ER00047603 - MOYENI TO BERGVILLE FROM MOYENI TAXI RANK, STRAIGHT WITH P288, TURN RIGHT TO KINGSWAY, TURN RIGHT TO TATHAM ROAD, TURN LEFT TO BERGVILLE TAXI RANK AND RETURN ON THE SAME ROUTE.			



LGKZNG43-2023-JAN

**REGION: ALL** 

Application Number: APP0149157 1)

3) Applicant: TB HADEBE ID NO. 5507015434086

Association: ESTCOURT DISTRICT TAXI ASSOCIATION

Existing Licence Holder: NOT APPLICABLE 5)

**ID NO.** NOT APPLICABLE

Type of application: NEW OPERATING LICENCE

Vehicle Type: MINIBUS 9)

Region: UTHUKELA 11)

7)

8) **Operating Licence Number: NOTAVAILABLE** 

**Existing Licence Holder Address:** 

Gazette Number: LGKZNG43-2023-JAN

1 X 15 (SEATED) + 0 (STANDING) 10)

Applicant Address:

NOT APPLICABLE

.. O BOX 793

**ESTCOURT** 

12.1 2202EK2202EN00050211 - WEMBEZI TO ESCOURT

> FROM APPROVED TAXI RANK IN WEMBEZI TO APPROVED TAXI RANK IN ESCOURT AND WEMBEZI RANK, INTO LONGHOMES, MAHHASHINI, KHWEZI, V. Q. DEPO, FIVE ROOM, NKWEZELA, TURN LEFT TO LOCKSLOY, NEWLANDS, LOADING AND OFFLOADING AND TURN INTO C SECTION LOADING AND OFFLOADING TURN RIGHT INTO P29 NTABAMHLOPHE ROAD INTO MARTIN ROAD, HELLET ROAD, CONNOR STREET AND TURN LEFT INTO ALEXANDRA STREET INTO TAXI RANK, OFFLOADING AND LOADING AND RETURN ALONG THE FORWARD ROUTE IN REVERSE.

2)

4)

6)

ALTERNATIVE ROUTE

FROM P29 NTABAMHLOPHE ROAD, INTO HARRY MILLER ROAD, SUBWAY ROAD, ALBERT STREET, PHILLIP STREET, AND TURN RIGHT INTO ALEXANDRA STREET INTO TAXI RANK. OFFLOADING, LOADING AND RETURN THE FORWARD ROUTE IN REVERSE.

SETTING DOWN AND PICKING UP PASSENGERS:

1. BACON FACTORY ROAD R103 INTO CONNOR STREET INTO ALEXANDRA STREET INTO TAXI RANK.

2. NARROWTEX INTO LOSKOP ROAD.
3. MASONITE INTO BROOMCLIFFE ROAD.
4. MASONITE INTO BANK ROAD.

5. MOSAIC INTO BANK ROAD.

2202EN2202DR10050199 - HLATHIKHULU TO MOOI RIVER 12.2

> FROM HLATHIKHULU TAXI RANK, INTO P169, PROCEED TO P1-7, INTO K. P. X. 0088 MOOI RIVER TAXI RANK AND RETURN ALONG THE FORWARD ROUTE IN REVERSE.

12.3 2202EN2202EN00050177 - CHARTER: FROM ESTCOURT TAXI RANK TO POINT WITHIN THE PROVINCE KZN ONLY. NO PICKING OR SETTING DOWN OF PASSENGERS EN ROUTE.

12.4

2202EN2202EN00050181 - CORNFIELDS TO ESCOURT FROM APPROVED TAXI RANK IN CORNFIELDS ALONG D489 LEFT INTO R74, LEFT INTO R103, INTO LORNE STREET, INTO HARDING STREET, INTO ALEXANDRA STREET TO APPROVED TAXI RANK IN ALEXANDRA STREET AND RETURN ALONG THE FORWARD ROUTE IN REVERSE (SUBJECT TO RESTRICTION NUMBER 5, PICKING UP AND SETTING DOWN ENROUTE).

ALTERNATIVE ROUTE

FROM APPROVED TAXI RANK IN FRERE, TURN RIGHT INTO R103, INTO LORNE STREET, INTO HARDING STREET, TURN INTO ALEXANDRA STREET INTO APPROVED TAXI RANK IN ALEXANDRA STREET AND RETURN ALONG FORWARD ROUTE IN REVERSE.
SETTING DOWN AND PICKING UP PASSENGERS.

1. BACON FACTORY ROAD R103 INTO CONNOR STREET INTO ALEXANDRA STREET INTO TAXI RANK. 2. NARROWTEX INTO LOSKOP ROAD.

3. MASONITE INTO BROOMCLIFFE ROAD. MASONITE INTO BANK ROAD.

5. MOSAIC INTO BANK ROAD.

12.5

2202EN2202EN00050182 - DUTCH GOODHOME - ESTCOURT
FROM APPROVED TAXI RANK IN D1246, DUTCH GOODHOME TURN RIGHT TO P29 LOADING TOWARDS ESCOURT PASS UMTSHEZI HIGH SCHOOL,
PROCEED ALONG P29 OFFLOADING, PASS SHAYAMOYA, NEWLANDS, LOCKSLOY, WEMBEZI TOWNSHIP ALONG P29 INTO MARTIN ROAD, HELLET
ROAD, RICHMOND ROAD, CONNOR STREET, TURN LEFT TO ALEXANDRA STREET INTO TAXI RANK OFFLOAD AND LOAD AND RETURN ALONG FORWARD ROUTE IN REVERSE.

ALTERNATIVE BOUTE

FROM P29 INTO HARRY MILLER ROAD, ALBERT STREET, INTO PHILLIP STREET AND ALONG ALEXANDRA STREET, INTO TAXI RANK.

2202EN2202EN00050183 - ESTCOURT TO MABHALONINI 12.6

FROM APPROVED TAXI RANK IN MABHALONINI, INTO AND ALONG R103, INTO DRUMMOND ROAD, LEFT INTO ALBERT STREET, RIGHT INTO PHILLIP STREET, INTO ALEXANDRA STREET, INTO ALEXANDRA STREET TAXI RANK AND RETURN ALONG THE FORWARD ROUTE IN REVERSE.

12.7 2202FN2202FN00050184 - FSIGODI WENI TO ESTCOURT

ZZUZZINZZUZZINUUSU 164 - ESIGODLWENI 170 ESIGODNI FROM APPROVED TAXI RANK IN ESIGODLWENI, INTO R17, INTO AND ALONG R103, INTO LORNE STREET, INTO HARDING STREET, INTO ALEXANDRA STREET, INTO ALEXANDRA TAXI RANK AND RETURN ALONG FORWARD ROUTE IN REVERSE.

12.8 2202EN2202EN00050196 - ESTCOURT - WEENEN

> FROM APPROVED TAXI RANK IN ESCOURT, ALEXANDRA STREET TO HARDING STREET, RIGHT INTO ALBERT STREET, INTO DRUMMOND STREET, INTO R103 TURN RIGHT INTO R74 (WEENEN), ENTER WEENEN INTO ADRIES PRETORIOUS STREET, INTO BELL STREET, JOIN VALLEY STREET, ENTER TAXI RANK OFFLOADING, LOADING AND RETURN ALONG FORWARD ROUTE ON REVERSE.



LGKZNG43-2023-JAN

**REGION: ALL** 

#### 12.9 2202EN2202EN00050197 - GCINUSIZI TO ESCOURT

FROM APPROVED TAXI RANK IN KWA-GCINUSIZI TURN RIGHT INTO P29. LOADING AND OFFLOADING TOWARDS ESCOURT PASS MTSHEZI HIGH SCHOOL, PROCEED ALONG P29 INTO MARTIN ROAD, INTO HELLET ROAD, INTO CONNOR STREET, LEFT INTO ALEXANDRA STREET, INTO TAXI RANK AND RETURN ALONG THE FORWARD ROUTE IN REVERSE.

FROM P29 LEFT INTO HARRY MILLER ROAD, RIGHT INTO SUBWAY ROAD, RIGHT INTO ALBERT STREET, LEFT INTO PHILLIP STREET INTO ALEXANDRA STREET TAXI RANK AND RETURN ALONG FORWARD ROTE IN REVERSE

### SETTING DOWN AND PICKING UP PASSENGERS:

- 1. BACON FACTORY ROAD R103 INTO CONNOR STREET INTO ALEXANDRA STREET INTO TAXI RANK.
- 2. NARROWTEX INTO LOSKOP ROAD
- 3. MASONITE INTO BROOMCLIFFE ROAD; 4. MOSAIC INTO BANK ROAD.

#### 2202FN2202FN00050198 - HLATHIKHULU TO ESCOURT 12.10

FROM APPROVED TAXI RANK IN HLATHIKHULU INTO C1326, INTO P391, ALONG D1240, PROCEED ALONG P28-9 VIA NHLALAKAHLE NTABAMHLOPHE POLICE STATION, TURN TO P29 LOADING ALONG THE ROUTE UP DUTCH GOODHOME, OFFLOADING ONLY ALONG P29 INTO MARTIN ROAD, HELLET ROAD, RICHMOND ROAD, CONNOR STREET, TURN LET INTO ALEXANDRA STREET INTO TAXI RANK ESCOURT AND RETURN ALONG FORWARD ROUTE IN REVERSE

FROM APPROVED TAXI RANK IN HLATHIKHULU P170, INTO R103, INTO DRUMMOND ROAD, INTO ALBERT STREET INTO HARDING STREET, INTO ALEXANDRA STREET RANK ESCOURT, DIRECT AND RETURN .

FROM APPROVED TAXI RANK IN HLATHIKHULU P171 INTO R103, INTO P29, HARRY MILLER ROAD, SUBWAY ROAD, ALBERT STREET, PHILLIP STREET, ALONG ALEXANDRA STREET INTO TAXI RANK ESCOURT AND RETURN.

OTTOM APPROVED TAXI RANK IN HLATHIKHULU INTO P28 JOIN P379, PASSING KWADLAMINI, KWANDABA, JOIN P29, PROCEED TO HARRY MILLER ROAD, SUBWAY ROAD, INTO ALBERT STREET, PHILLIP STREET, ALEXANDRA STREET, INTO TAXI RANK ESCOURT. OFFLOADING, LOADING AND RETURN

### SETTING DOWN AND PICKING UP PASSENGERS:

- BACON FACTORY ROAD R103 INTO CONNOR STREET INTO ALEXANDRA STREET INTO TAXI RANK.
- NARROWTEX INTO LOSKOP ROAD;
  MASONITE INTO BROOMCLIFFE ROAD;
  MASONITE INTO BANK ROAD; AND
- 5. MOSAIC INTO BANK ROAD.

#### 12.11 2202EN2202EN00050201 - ESCOURT HOSTEL TO ESCOURT

FROM ESCOURT TAXI RANK INTO ALEXANDRA STREET, RIGHT INTO HARDING STREET, LEFT INTO ALBERT STREET, INTO EXTENSION ROAD, INTO DRUMMOND ROAD, LEFT INTO LORNE STREET, INTO R103, LEFT INTO KEMPS ROAD AND PROCEED TO THE HOSTEL TAXI RANK AND RETURN ALONG THE FORWARD ROUTE IN REVERSE

### 12.12

2202EN2202EN00050203 - ESTCOURT TO KWA-DLAMINI FROM APPROVED TAXI RANK IN KWA-DLAMINI INTO P379 LOADING AND OFFLOADING INTO EMTSHEZI HIGH SCHOOL AND TURN RIGHT INTO P29 NTABAMHLOPHE ROAD, OFFLOADING ONLY, PASS SHAYAMOYA, NEWLANDS, LOCKSLOY AND WEMBEZI, INTO MARTIN ROAD, HELLET ROAD, RICHMOND ROAD, CONNOR STREET, TURN LEFT INTO ALEXANDRA STREET INTO TAXI RANK AND RETURN THE FORWARD ROUTE IN REVERSE.

FROM P29 INTO HARRY MILLER ROAD, SUBWAY ROAD, ALBERT STREET, PHILLIP STREET, ALONG ALEXANDRA STREET INTO TAXI RANK

FROM P29 INTO HARRY MILLER ROAD, SUBWAY ROAD, ALBERT STREET, PHILLIP STREET, ALONG ALEXANDRA STREET INTO TAXI RANK OFFLOADING, LOADING AND RETURN.

### 2202EN2202EN00050204 - MHUBHENI TO ESTCOURT 12.13

22/02/EN/20/2EN/20/2042- MHUBBHENI TO ESTOUDHI FROM MHUBHENI TAXI RANK INTO D1381 LOADING AND OFFLOADING ALONG THE WAY. PASS GREYSTONE, HILTON FARM, WEMBEZI OFFLOADING AND TURN RIGHT INTO P29 NTABAMHLOPHE ROAD, OFFLOADING, INTO MARTIN ROAD, HELLET ROAD, RICHMOND ROAD, CONNOR STREET, AND TURN LEFT INTO ALEXANDRA STREET INTO TAXI RANK AND RETURN ALONG THE FORWARD ROUTE IN REVERSE. FROM MHUBHENI ALONG P17, DALTON, LOADING AND OFFLOADING ALONG THE WAY, PASS GREYSTONE, BLUE HAZE, INTO P29 NTABAMHLOPHE

ROAD, INTO MARTIN ROAD, HELLET ROAD, CONNOR STREET, AND TURN LEFT INTO ALEXANDRA STREET, INTO TAXI RANK, OFFLOADING, LOADING AND RETURN.

FROM P29 INTO HARRY MILLER ROAD, RIGHT INTO SUBWAY ROAD, RIGHT INTO ALBERT STREET, LEFT INTO PHILLIP STREET, INTO ALEXANDRA STREET, INTO THE TAXI RANK AND RETURN.

FROM P29. INTO HARY MILLER ROAD, INTO SUBWAY ROAD,INTO ALBERT STREET INTO PHILLIPS STREET INTO ALEXANDRA STREET INTO TAXI RANK

### 12.14 2202EN2202EN00050205 - MDWEBU TO ESCOURT

FROM APPROVED TAXI RANK IN NDWEBU INTO AND ALONG D1382, LEFT INTO P29, PASS EMTSHEZI HIGH SCHOOL, SHAYAMOYA, NEWLANDS, LOCHSLOY, WEMBEZI, INTO MARTIN ROAD, HELLET ROAD, RICHMOND ROAD, CONNOR STREET, LEFT INTO ALEXANDRA STREET, INTO TAXI RANK AND RETURN ALONG THE FORWARD IN REVERSE.

#### 12.15 2202EN2202EN00050206 - PHAPHAKHULU TO ESCOURT

FROM APPROVED TAXI RANK IN PHAPHAKHULU, INTO SAGITTARIUS AVENUE, PHAPHAKHULU INTO R74, WEENEN ROAD AND LEFT TO ESIGODLWENI, LOADING AND OFFLOADING AND TURN RIGHT INTO R74, INTO R103, INTO LORNE STREET, INTO HARDING STREET AND TURN RIGHT INTO ALEXANDRA STREET INTO THE TAXI RANK, OFFLOADING, LOADING AND RETURN ALONG THE FORWARD ROUTE IN REVERSE.



LGKZNG43-2023-JAN

**REGION: ALL** 

#### 2202EN2202EN00050207 - SHAYAMOYA TO ESCOURT. 12.16

FROM APPROVED TAXI RANK IN KWA-XABA STORE, INTO BOSHI, INTO SHAYAMOYA A, INTO SHAYAMOYA B , RIGHT INTO P29, NTABAMHLOPHE ROAD, LOADING AND OFFLOADING, PASS SHAYAMOYA, NEWLANDS, LOCHSLOY, WEMBEZI, OFFLOADING ONLY, INTO MARTIN ROAD, INTO HELLET ROAD, RICHMOND ROAD, CONNOR STREET, INTO ALEXANDRA STREET INTO THE TAXI RANK. OFFLOADING, LOADING AND RETURN ALONG THE FORWARD ROUTE IN REVERSE.

FROM P29 INTO HARRY MILLER ROAD, SUBWAY ROAD, ALBERT STREET, ALONG ALEXANDRA STREET INTO THE TAXI RANK AND RETURN ALONG THE FORWARD ROUTE IN REVERSE.

SETTING DOWN AND PICKING UP PASSENGERS:

1.BACON FACTORY ROAD R103 INTO CONNOR STREET INTO ALEXANDRA STREET INTO TAXI RANK.

2.NARROWTEX INTO LOSKOP ROAD.

3.MASONITE INTO BROOMCLIFFE ROAD.

4.MASONITE INTO BANK ROAD. 5.MOSAIC INTO BANK ROAD.

#### 12.17 2202EN2202EN00050208 - ESTCOURT TO ESTCOURT

ZZOZENIZZOZENOU030208 - ESTOUGHT TO ESTOUGHT TO ESTOUGHT TO FROM APPROVED TAXI RANK IN MYUNDLWENI KWANDABA, MHLUNGWINI SCHOOL, A 1416, LOADING AND OFFLOADING INTO EMTSHEZI HIGH SCHOOL, INTO P29, NTABAMHLOPHE ROAD, OFFLOADING ONLY PASS SHAYAMOYA, NEWLANDS, LOCKSLOY, WEMBEZI INTO A MARTIN ROAD, HELLET ROAD, RICHMOND ROAD, CONNOR STREET AND TURN LEFT INTO ALEXANDRA STREET INTO THE TAXI RANK, OFFLOADING AND LOADING AND RETURN ALONG THE FORWARD ROUTE IN REVERSE

### ALTERNATIVE

INTO HARRY MILLER ROAD, SUBWAY ROAD, ALBERT STREET ALONG ALEXANDRA STREET, INTO THE TAXI RANK, OFFLOADING, LOADING FROM P29 INT AND RETURN.

#### 12.18 2202EN2202EN00050210 - SOBABILI TO ESCOURT

FROM APPROVED TAXI RANK IN SOBABILI, INTO AND ALONG D1241, LEFT INTO P29 NTABAMHLOPHE ROAD LOADING AND OFFLOADING. PASS EMTSHEZI HIGH SCHOOL, SHAYAMOYA, NEWLANDS, LOCHSLOY, WEMBEZI INTO MARTIN ROAD, HELLET ROAD, RICHMOND ROAD, CONNOR STREET, TURN LEFT INTO ALEXANDRA STREET INTO THE TAXI RANK AND RETURN ALONG THE FORWARD ROUTE IN REVERSE

### ALTRERANTIVE ROUTE

FROM P29 INTO HARRY MILLER ROAD, SUBWAY ROAD, ALBERT STREET, PHILLIP STREET ALONG ALEXANDRA STREET INTO THE TAXI RANK AND RETURN

SETTING DOWN AND PICKING UP PASSENGERS:

1.BACON FACTORY ROAD R103 INTO CONNOR STREET INTO ALEXANDRA

STREET INTO TAXI RANK.

2.NARROWTEX INTO LOSKOP ROAD.

3.MASONITE INTO BROOMCLIFFE ROAD.

4 MASONITE INTO BANK BOAD

5.MOSAIC INTO BANK ROAD.

### 12.19 2202EN2203BL10050215 - ESTCOURT TO ZWELISHA:

FROM APPROVED TAXI RANK IN ZWELITSHA LOCATION AND TURN LEFT INTO P29 NTABAMHLOPHE ROAD LOADING AND OFFLOADING ALONG THE WAY. UP TO WEMBEZI, PROCEED ALONG P29, INTO MARTIN ROAD, HELLET ROAD, RICHMOND ROAD, CONNOR STREET ,TURN INTO ALEXANDRA STREET INTO TAXI RANK AND RETURN ALONG THE FORWARD ROUTE IN REVERSE.

### 12.20

KZPRERC2796246 - ESTCOURT TO KHWEZI
FROM APPROVED TAXI RANK IN ESTCOURT WITH PASSENGERS TURN RIGHT INTO ALEXANDRA STREET CROSSING ROBOTS TURN RIGHT PATERSON
STREET, LEFT INTO ALBERT STREET DROP/PICK ALONG LEFT LORNE STREET CROSSING THE BRIDGE DROP/PICK PROCEED, TURN LEFT KEMPS
ROAD, PROCEED STRAIGHT THEN RIGHT UNNAMED ROAD TO KHWEZI DROPPING OFF PASSENGERS AND PICKING UP PASSENGERS ALONG ROAD IN
REVERSE ROUTES TO ESTCOURT TAXI RANK.
ALTERNATIVE BACKWARD ROUTE:

ARCHIVATIVE DOCUMENT TO THE PASSENGERS INTO LEFT KEMPS ROAD, TURN RIGHT R103 CROSSING THE BRIDGE BECOMES LORNE STREET STRAIGHT TILL HARDING STREET LEFT ALBERT STREET RIGHT PHILIP STREET THEN RIGHT INTO APPROVED TAXI RANK IN ESTCOURT DROPPING/PICKING PASSENGERS.



LGKZNG43-2023-JAN

**REGION: ALL** 

١	Ap	plication	Number:	APP0149158

3)

Applicant: T MLAMBO ID NO. 5906095623081 Association: BERGVILLE TAXI ASSOCIATION

**Existing Licence Holder:** NOT APPLICABLE **ID NO.** NOT APPLICABLE 5)

Type of application: NEW OPERATING LICENCE 7)

Vehicle Type: MINIBUS 9)

11) Region: UTHUKELA

Gazette Number: LGKZNG43-2023-JAN 2)

Applicant Address: P.O BOX 397 BERGVILLE 4)

Existing Licence Holder Address: NOT APPLICABLE 6)

Operating Licence Number: NOTAVAILABLE 8)

1 X 15 (SEATED) + 0 (STANDING) 10)

2202F721001900047618 - SANDLWANA - BERGVILLE FROM SANDLWANA TAXI RANK, STRAIGHT WITH P1359 TO BERGVILLE, RETURN ON THE SAME ROUTE. 12.1



LGKZNG43-2023-JAN

**REGION: ALL** 

1)	Application Number: APP0149161	2)	Gazette Number: LGKZNG43-2023-JAN	
3)	Applicant: PHUNGULA TP ID NO. 8910135914085 Association: MATIMATOLO TAXI ASSOCIATION	4)	Applicant Address: P O BOX 466 GREYTOWN 3250	
5)	Existing Licence Holder: NOT APPLICABLE ID NO. NOT APPLICABLE	6)	Existing Licence Holder Address: NOT APPLICABLE	
7)	Type of application: NEW OPERATING LICENCE	8)	Operating Licence Number: NOTAVAILABLE	
9)	Vehicle Type: MINIBUS	10)	1 X 15 (SEATED) + 0 (STANDING)	
11)	Region: UMGUNGUNDLOVU			
12.1	2202C72100H310054925 - 2. MATIMATOLO TO PIETERMARITZBURG  FROM MATIMATOLO VIA D1627, TURN LEFT TO R74, PASS WELGEGUND GARAGE, THROUGH GREYTOWN AND JOIN R33, PASS NEW HANOVER TO PIETERMARITZBURG, CHURCH STREET, TURN RIGHT TO PIETERMARITZ STREET TO CHURCH STREET TO RANK (KWAMDAPHUNA), OFFLOAD AND LOAD PASSENGERS BACK TO MATIMATOLO VIA SAME ROUTE (NO PICKING UP IN GREYTOWN).			
12.2	2202C72100H310054928 - RIETVLEI TO PIETERMARITZBURG  FROM RIET VLEI TAXI RANK VIA R74, PASS HOWICK TO N3 TO PIETERMARITZBURG, BY CHURCH STREET AND TURN LEFT TO PIETERMARITZ STREET AND AGAIN TO CHURCH STREET TO KWAMDAPHUNA RANK WHERE WE OFFLOAD AND LOAD PASSENGERS BACK TO RIETVLEI.			
12.3	2202C72202C700054924 - ESHANE TO GREYTOWN  FROM SHANE VIA D1627 AND R74, PASS WELGEGUND GARAGE TO GREYTOWN TURN LEFT TO SURGENT STREET OFFLOAD AND LOAD PASSENGERS BACK TO SHANE VIA SAME ROUTE.			
12.4	2202C72202C700054929 - ENTEMBENI TO GREYTOWN  FROM NTEMBISWENI VIA D1327 TO R74 PASS WELGEGUND GARAGE TO GREYTOWN TURN LEFT TO MATLAND STREET RIGHT INTO SURGENT STREET TO THE RANK OFF LOAD AND LOAD BACK TO MATIMATOLO VIA SAME ROUTE.			
12.5	2202C72202C700054930 - MBALANE TO GREYTOWN  FROM MBALANE VIA D21 PASS GREYTOWN TURN TO R622 TO GREYTOWN TURN RIGHT TO DURBAN STREET RIGHT INTO BELL STREET LEFT INTO SURGESNT STREET LOAD BACK TO MBALANE VIA SAME ROUTE.			
12.6	2202C72207KA00054926 - MATIMATOLO TO DURBAN FROM MATIMATOLO VIA D1627, TURN LEFT TO R74, PASS WELGEGUND GARAGE THROUGH GREYTOWN, JOIN R33, PASS NEW HANOVER, PASS PIETERMARITZBURG, JOIN N3 AGAIN TO DURBAN, OFFLOAD PASSENGERS TO BEREA STREET AND LOAD BACK TO MATIMATOLO USING THE SAME ROUTE.			
12.7	2202C72207KA00054927 - ESHANE TO KRANSKOP			

FROM SHANE VIA D1627 PASS AHRENS TURN RIGHT TO R74, TURN LEFT TO KRANSKOP , TURN LEFT TO THE RANK OFFLOAD AND LOAD PASSENGERS BACK TO MATIMATOLO VIA SAME ROUTE.



LGKZNG43-2023-JAN

**REGION: ALL** 

Application Number: APP0149165

3)

Applicant: SJ MDAKANE ID NO. 5204165290084 Association: BERGVILLE TAXI ASSOCIATION

**Existing Licence Holder:** NOT APPLICABLE **ID NO.** NOT APPLICABLE 5)

Type of application: NEW OPERATING LICENCE 7)

Vehicle Type: MINIBUS 9)

11) Region: UTHUKELA

Gazette Number: LGKZNG43-2023-JAN 2)

**Applicant Address:** P.O BOX 397 BERGVILLE 4)

Existing Licence Holder Address: NOT APPLICABLE 6)

Operating Licence Number: NOTAVAILABLE 8)

1 X 15 (SEATED) + 0 (STANDING) 10)

2202F721001900047650 - OKHOMBE - BERGVILLE FROM OKHOMBE TAXI RANK STRAIGHT WITH D1264, TURN RIGHT TO P288, TURN RIGHT TO P340, TURN RIGHT TO KINGSWAY, TURN RIGHT TO TATHAM ROAD, TURN LEFT TO WEST STREET, TURN LEFT TO BERGVILLE TAXI RANK AND RETURN TO THE SAME ROUTE. 12.1

12.1



### **GAZETTE**

LGKZNG43-2023-JAN

**REGION: ALL** 

Application Number: APP0149167 Gazette Number: LGKZNG43-2023-JAN 1) 2) 3) Applicant: Z CHAMANE 4) Applicant Address: ID NO. 7402281038084 LOT 11024 HAMMONDS FARM WATERLOO Association: M.N.R (UMLAZI WEST) TAXI ASSOCIATION **VERULUM** 4319 Existing Licence Holder: NOT APPLICABLE **Existing Licence Holder Address:** 5) 6) ID NO. NOT APPLICABLE NOT APPLICABLE Type of application: NEW OPERATING LICENCE Operating Licence Number: LGKZN1203000893 7) 8)

220BG92206LS00192412 - CORNER OF NGQWELE ROAD AND UKHOZI ROAD UMLAZI STATION? DURBAN (ALTERNATIVE).

9) Vehicle Type: MINIBUS TAXI 10) 1 X 9-16 (SEATED) + 0 (STANDING) 11) Region: NINGIZMU 2

FROM THE CORNER OF NGWELE ROAD AND UKHOZI ROAD (UMLAZI STATION) ALONG NGQWELE ROAD LEFT INTO MANGOSUTHU HIGHWAY RIGHTR INTO ROAD 1403, INTO ROAD 1203, RIGHT INTO ROAD NO 1204 AND PROCEED TO EZINDONGENI OFF LOAD AND LOAD LEFT INTO MANGOSUTHU HIGHWAY INTO M4 INTO WEST STREET RIGHT INTO TO POINT ROAD, RIGHT INTO BAY TERRACE, RIGHT INTO SHEPTONE STREET, LEFT INTO PINE STREET TO PINE STREET OR UNIVERSITY AVENUE TAXI RANK, LOAD AND RETURN IN REVERSE.

12.2 220BG92202.JH00192415 - CORNER OF NOWELE ROAD AND UKHOZI ROAD UMLAZI STATION - CLAIRWOOD.

FROM THE CORNER OF NGWELE ROAD AND UKHOZI ROAD (UMLAZI STATION) ALONG NGQWELE ROAD INTO ROAD 1103, RIGHT INTO SIMELANE ROAD INTO MUGABE ROAD. RIGHT INTO SOUTH SPINAL ROAD PROCEED TO UMLAZI CC.

RETURN ALONG SOUTH SPINAL ROAD, LEFT INTO MUGABE ROAD INTO SIMELANE ROAD, RIGHT INTO ROAD NO 1103, LEFT INTO ROAD NO 1103, LEFT INTO ROAD 1204 AND PROCEED TO EZINDONGENI OFF LOAD AND LOAD. INTO MANGOSUTHU HIGHWAY, LEFT INTO OLD SOUTH COAST ROAD, LEFT INTO PENDLEBURY ROAD, RIGHT INTO LEICHESTER ROAD, LEFT INTO KENYON HOWDEN ROAD, RIGHT IONTO MONCLAIR ROAD, RIGHT INTO WOOD ROAD, INTO ROLAND CHAMPAN DRIVE, RETURN IN REVERSE.

12.3 220BG9220BGC00192418 - CORNER OF NGQWELE ROAD AND UKHOZI ROAD UMLAZI STATION - BLUFF.

FROM THE CORNER OF NGWELE ROAD AND UKHOZI ROAD (UMLAZI STATION) ALONG NGQWELE ROAD LEFT INTO MANGOSUTHU HIGHWAY, LEFT INTO ROAD NO 403 RIGHT INTO VENI YENI ROAD, RIGHT INTO SOLOMON MAHLANGU ROAD, LEFT INTO MANGOSUTHU HIGHWAY, MANGOSUTHU HIGHWAY M4(SOUTHERN FREEWAY), HIMALAYS OFF RAMP INTO SERVICES ROAD RIGHT INTO DURANTA ROAD, LEFT INTO TARA ROAD, INTO GRAY'S INN ROAD AND PROCEED RIGHT INTO TARA ROAD INTO WESLEY ROAD, LEFT INTO LIGHT HOUSE ROAD, LEFT INTO BLUFF ROAD (M16), AND PROCEED TO SOUTH COAST ROAD, LEFT INTO SOUTH COAST ROAD RIGHT INTO MANGOSUTHU HIGHWAY AND PROCEED TO THE STARING POINT AS PER FORWARD ROUTE IN REVERSE.CONDITION: NO PICKING UP OF PASSENGERS ALONG THE ROUTE OTHER THEN THOSE DESTINED FOR UMLAZI.

12.4 220BG92202JB00192419 - CORNER OF NQWELE ROAD AND UKHOZI ROAD UMLAZI STATION – JACOBS.

FROM THE CORNER OF NGWELE ROAD AND UKHOZI ROAD (UMLAZI STATION) ALONG NGQWELE ROAD LEFT INTO ROAD NO 804, INTO ZIHLAHLA ROAD, RIGHT INTO UKHOZI ROAD, LEFT INTO MANGOSUTHU HIGHWAY AND PROCEED TO CORNER OF ROAD NO 1202 AND MANGOSUTHU HIGHWAY (EZINDONGENI) OFFLOAD AND LOAD, INTO MANGOSUTHU HIGHWAY HAYGOUTHERN FREEWAY), HIMALAYAS ROAD OFF RAMP, RIGHT INTO DURANTA ROAD, LEFT INTO LANSDOWNE ROAD, RIGHT INTO LERWICK ROAD, LEFT INTO CHAMBERLAIN ROAD, LEFT INTO BLUFF ROAD, LEFT INTO SOUTH COAST ROAD AND RETURN ALONG THE SAME ROUTE.

11.B. JACOBS VIA WEMA: MANGOSUTHU HIGHWAY, SOUTH COASTS ROAD, RIGHT INTO HIMALAYAS ROAD AND CONTINUE AS PER ROUTE (A) ABOVE.

12.5 220BG92206RK00192420 - CORNER OF NQWELE ROAD AND UKHOZI ROAD UMLAZI STATION – PINETOWN

FROM THE CORNER OF NGWELE ROAD AND UKHOZI ROAD (UMLAZI STATION) ALONG UKHOZI ROAD, LEFT INTO MAGOSUTHU HIGHWAY AND PROCEED TO CORNER OF ROAD 1202 AND MANGOSUTHU HIGHWAY (EZINDONGENI) OFF LOAD AND LOAD, MANGOSUTHU HIGHWAY, N2 FREEWAY, N3 (WESTERN FREEWAY), M13, LEFT INTO EDEN ROAD OFF RAMP, RIGHT INTO STAPLETON ROAD, LEFT INTO OLD MAIN ROAD, RIGHT INTO ESCOM ROAD, LEFT INTO SHEPSTONE ROAD, RIGHT INTO CROMPTON ROAD, RIGHT INTO HILL STREET AND PROCEED TO TAXI RANK AND RETURN ALONG THE SAME ROUTE IN REVERSE.

12.6 220BG9220BG500192407 - CORNER OF NGQWELE ROAD AND UKHOZI ROAD UMLAZI STATION - EMAWELENI.

FROM CORNER OF NGQWELE ROAD AND UKHOZI ROAD (UMLAZI STATION) ALONG NGQWELE ROAD LEFT INTO ROAD 804 INTO ZIHLAHLA ROAD RIGHT INTO UKHOZI ROAD LEFT INTO MANGOSUTHU HIGHWAY AND PROCEED TO CORNER OF ROAD 1202 AND MANGOSUTHU HIGHWAY (EZINDONGENI) OFF LOAD AND LOAD TURN LEFT INTO ROAD NO 2003 AND PROCEED TO EMAWELENI AND RETURN TO UMLAZI STATION ALONG OF THE ROUTES BELOW.

12.7 220BG9220BG600192409 - CORNER OF NGQWELE ROAD AND UKHOZI ROAD UMLAZI STATION - EZIMBUZINI

FROM THE CORNER OF NGWELE ROAD AND UKHOZI ROAD (UMLAZI STATION) ALONG NGQWELE ROAD RIGHT INTO MANGOSUTHU HIGHWAY LEFT INTO JOSAIH DIAMINI ROAD, INTO ROAD NO 1102 LEFT INTO ROAD NO 1103 RIGHT INTO MANGOSUTHU HIGHWAY AND PROCEED TO EZINDONGENI OFF LOAD AND LOAD TURN RIGHT INTO VENI YENI ROAD INTO ROAD NO 12 INTO OLD SOUTH COAST ROAD TO REUNION STATION TO DROP OFF PASSENGERS AND RETURN ALONG OLD SOUTH COAST ROAD INTO ROAD NO 12 AND PROCEED TO EZIMBUZINI TAXI RANK.

12.8 220BG921004R00192410 - CORNER OF NQWELE ROAD AND UKHOZI ROAD UMLAZI STATION - DURBAN (PINE STREET TAXI RANK).

FROM THE CORNER OF NGWELE ROAD AND UKHOZI ROAD (UMLAZI STATION) ALONG UKHOZI ROAD RIGHT INTO MANGOSUTHU HIGHWAY LEFT INTO JOSIAH DLAMINI ROAD RIGHT INTO MPEVU ROAD LEFT INTO ROAD NO 108075 AND RETURN LEFT TO MPEVU ROAD LEFT INTO SOQALABA AVENUE INTO SIQANDU ROAD AND RETURN ALONG SINQANDU INTO SOQALABA AVENUE RIGHT INTO MPEVU ROAD RIGHT INTO ROAD NO 1002 LEFT INTO ROAD 1103 RIGHT INTO MANGOSUTHU HIGHWAY AND PROCEED TO EZINDONDENI OFF LOAD AND LOAD TURN INTO THE M4 RIGHT INTO WEST STREET. FIELD STREET TO PINE TAXI RANK.



LGKZNG43-2023-JAN

	Province of Kwazulu-Natal			
1)	Application Number: APP0149169	2)	Gazette Number: LGKZNG43-2023-JAN	
3)	Applicant: PHUNGULA TP ID NO. 8910135914085 Association: KRANSKOP TAXI ASSOCIATION	4)	Applicant Address: P O BOX 466 GREYTOWN 3250	
5)	Existing Licence Holder: NOT APPLICABLE ID NO. NOT APPLICABLE	6)	Existing Licence Holder Address: NOT APPLICABLE	
7)	Type of application: NEW OPERATING LICENCE	8)	Operating Licence Number: NOTAVAILABLE	
9)	Vehicle Type: MINIBUS	10)	1 X 15 (SEATED) + 0 (STANDING)	
11)	Region: UMGUNGUNDLOVU			
12.1	2202C722068T10054174 - KRANSKOP TO PIETERMARITZBURG AND RET	URN		
	FROM KRANSKOP TAXI RANK TURN RIGHT ALWYN STREET AND JOIN MAIN ROAD, FROM MAIN ROAD TURN RIGHT R74 AND THEN TURN LEFT AHERNS R33 TO LEFT MISPAH R33 DELIVER PASSENGERS TO PIETERMARITZBURG ON R33 ROAD, PICK AND DROP NEW HANOVER, MPOLWENI UNTIL PIETERMARITZBURGIN CHURCH STREET AND DELIVER THE PASSENGERS TOWN TO MASUKWANA TAXI ASSOCIATION AND RETURN.			
12.2	2207KA1205GJ10054181 - KRANSKOP TO JOHANNESBURG AND RETURN	٧.		
	FROM KRANSKOP TAXI RANK JOIN ALWYN STREET AND TURN RIGHT A WEENEN, JOIN R104 TO N11, FROM N11 TO N3 AND M1 IN JOHANNESBU COMMITION INTO WANDERES TAXI AND RETURN.	T MAIN ROA JRG FROM M	D STRAIGHT TO R74 TURN RIGHT AT R74 PASS GREYTOWN TO 11 JOIN JOE SLOVO STREET TO ANDERSON STREET AND THEN TO	
12.3	2207KA22027Q10054167 - KRANSKOP TO STANGER AND RETURN.			
	FROM KRANSKOP TAXI RANK TO ALWYN STREET AND TURN TO MAIN F STANGER AT STANGER R74 TURN RIGHT KINGSHAKA ROAD AND LEFT TO STANGER TAXI RANK AND RETURN.			
12.4	2207KA2202C700054172 - KRANSKOP TO GREYTOWN. FROM KRANSKOP TAXI RANK TURN RIGHT ALWYN STREET, FROM ALWYN STREET TURN RIGHT MAIN ROAD AND TURN RIGHT R74 STRAIGHT TO GREYTOWN FROM DURBAN STREET TURN LEFT MAIKLAND STREET AND TURN RIGHT SARGEANT STREET TO GREYTOWN TAXI RANK AND RETURN.			
12.5	2207KA2206LS10054162 - KRANSKOP TO DURBAN AND RETURN:			
	FROM KRANSKOP TAXI RANK TURN RIGHT TO ALWYN STREET, FROM ALWYN TURN RIGHT TO MAIN ROAD, AND THEN TURN LEFT TO R74 DOWN TO STANGER. FROM STANGER JOIN N2 STRAIGHT TO DURBAN FROM N2 TURN LEFT TO M41 AND TURN LEFT TO M4, JOIN M17 FROM M4 TO UMNGENI ROAD AND TURN RIGHT TO LEOPOLD ROAD FROM THERE TO M13 BEREA, TURN RIGHT TO WARWICK AVENUE ROM M13 BEREA AND THEN JOIN M4 NORTH COAST ALICE STREET TO YMCA RANK IN DURBAN AND RETURN.			
12.6				
	FROM KRANSKOP TAXI RANK TO ALWYN STREET FROM ALWYN STREET TURN RIGHT TO MAIN TURN ELFT KWAJIM R74 TIO P110 AND TURN LEFT R102, FROM R102 TOP P415 AND TURN RIGHT TO P459 AND LEFT MANDINI TAXI RANK AND RETURN.			
12.7	2207KA2207KA00054169 - KRANSKOP TO MAPHUMALO AND RETURN.			
	FROM KRANSKOP TAXI RANK JOIN ALWYN STREET AND RIGHT MAIN ROAD, FROM MAIN ROAD TURN LEFT R74 PASS KWAMXHOSA RANK PICK AND DROP RIGHT TO KWAMAPHUMALO. FROM R74 TURN RIGHT D893 TO MAPHUMALO TAXI RANK AND RETURN.			
12.8	2207KA2207KA00054178 - KRANSKOP TO NTUNJAMBALI AND RETURN.			
	FROM KRANSKOP TAXI RANK TURN RIGHT ALWYN STREET TO MAIN ROAND DROP AND RETURN.	DAD, TURN L	EFT TO MAIN ROAD STRAIGHT TO D1338 NTUNJAMBILI RANK PICK	
12.9	2207KA2207KA00054180 - KRANSKOP TO NDONDONDWANE AND RETUR	RN		
	FROM KRANSKOP TAXI RANK TURN RIGHT ALWYN STREET AND THEN NDONDONWANE TAXI RANK USING D881 AND RETURN - PICK AND DRO		AD , TAKE LEFT FROM ALWYN AND PASS NTUNJAMBILI TO	
12.10	2207KA2207XJ10054164 - KRANSKOP TO EMPANGENI AND RETURN			
	FROM KRANSKOP TAXI RANK TO ALWYN STREET TURN RIGHT TO MAN ROAD AND THEN TURN LEFT TO P74, FROM P74 TURN LEFT AT KWAJIM TO P110, TURN LEFT TO R102, FROM P110 STRAIGHT TO GINGINDLOVU AND LEFT R66 TO RIGHT R102 AGAIN STRAIGHT TO EMPANGENI, AT EMPANGENI RAIL TAXI RANK OFF LOAD AND CONTINUE TO EMPANGENI TOP RANK, FROM EMPANGENI RAIL TAXI RANK TURN RIGHT TO TANNER ROAD TO MAXWELL STREET AND THEN TURN LEFT TO BYNNE STREET AND TURN RIGHT TO EMPANGENI TOP RANK AND RETURN.			



LGKZNG43-2023-JAN

**REGION: ALL** 

Application Number: APP0149170

3)

Applicant: ZA HLATSHWAYO ID NO. 6906225334087 Association: BERGVILLE TAXI ASSOCIATION

**Existing Licence Holder:** NOT APPLICABLE **ID NO.** NOT APPLICABLE 5)

Type of application: NEW OPERATING LICENCE 7)

Vehicle Type: MINIBUS 9)

11) Region: UTHUKELA

Gazette Number: LGKZNG43-2023-JAN 2)

**Applicant Address:** P.O BOX 397 BERGVILLE 4)

Existing Licence Holder Address: NOT APPLICABLE 6)

Operating Licence Number: NOTAVAILABLE 8)

1 X 15 (SEATED) + 0 (STANDING) 10)

2203AU21001900047649 - MASWAZINI TO BERGVILLE
MASWAZNIN TAXI RANK STRAIGHT WITH P1359, TURN RIGHT TO P340, LEFT TO KINGSWAY, TURN RIGHT TO TATHAM ROAD, TURN LEFT TO WEST
STREET, TURN LEFT TO BERGVILLE TAXI RANK AND RETURN TO THE SAME ROUTE. 12.1



LGKZNG43-2023-JAN

**REGION: ALL** 

1) Application Number: APP0149171

3) Applicant: Z CHAMANE ID NO. 7402281038084

Association: M.N.R (UMLAZI WEST) TAXI ASSOCIATION

5) Existing Licence Holder: NOT APPLICABLE

**ID NO. NOT APPLICABLE** 

7) Type of application: NEW OPERATING LICENCE

9) Vehicle Type: MINIBUS TAXI

11) Region: NINGIZMU 2

2) Gazette Number: LGKZNG43-2023-JAN

4) Applicant Address:

LOT 11024 HAMMONDS FARM WATERLOO VERULUM 4319

6) Existing Licence Holder Address:

NOT APPLICABLE

8) Operating Licence Number: LGKZN1203000892

10) 1 X 9-16 (SEATED) + 0 (STANDING)

12.1 220BG92206LS00192412 - CORNER OF NGQWELE ROAD AND UKHOZI ROAD UMLAZI STATION? DURBAN (ALTERNATIVE).

FROM THE CORNER OF NGWELE ROAD AND UKHOZI ROAD (UMLAZI STATION) ALONG NGQWELE ROAD LEFT INTO MANGOSUTHU HIGHWAY RIGHTR INTO ROAD 1403, INTO ROAD 1203, RIGHT INTO ROAD NO 1204 AND PROCEED TO EZINDONGENI OFF LOAD AND LOAD LEFT INTO MANGOSUTHU HIGHWAY INTO M4 INTO WEST STREET RIGHT INTO TO POINT ROAD, RIGHT INTO BAY TERRACE, RIGHT INTO SHEPTONE STREET, LEFT INTO PINE STREET TO PINE STREET OR UNIVERSITY AVENUE TAXI RANK, LOAD AND RETURN IN REVERSE.

12.2 220BG92202JH00192415 - CORNER OF NOWELE ROAD AND UKHOZI ROAD UMLAZI STATION - CLAIRWOOD.

FROM THE CORNER OF NGWELE ROAD AND UKHOZI ROAD (UMLAZI STATION) ALONG NGQWELE ROAD INTO ROAD 1103, RIGHT INTO SIMELANE BOAD INTO MUGARE ROAD, RIGHT INTO SOLITH SPINAL ROAD PROCEED TO LIMI AZI CC

RETURN ALONG SOUTH SPINAL ROAD, LEFT INTO MUGABE ROAD INTO SIMELANE ROAD, RIGHT INTO ROAD NO 1103, LEFT INTO ROAD NO 1103, LEFT INTO ROAD 1204 AND PROCEED TO EZINDONGENI OFF LOAD AND LOAD. INTO MANGOSUTHU HIGHWAY, LEFT INTO OLD SOUTH COAST ROAD, LEFT INTO PENDLEBURY ROAD, RIGHT INTO LEICHESTER ROAD, LEFT INTO KENYON HOWDEN ROAD, RIGHT IONTO MONCLAIR ROAD, RIGHT INTO WOOD ROAD, INTO ROLAND CHAMPAN DRIVE, RETURN IN REVERSE.

12.3 220BG9220BGC00192418 - CORNER OF NGQWELE ROAD AND UKHOZI ROAD UMLAZI STATION - BLUFF.

FROM THE CORNER OF NGWELE ROAD AND UKHOZI ROAD (UMLAZI STATION) ALONG NGQWELE ROAD LEFT INTO MANGOSUTHU HIGHWAY, LEFT INTO ROAD NO 403 RIGHT INTO VENI YENI ROAD, RIGHT INTO SOLOMON MAHLANGU ROAD, LEFT INTO MANGOSUTHU HIGHWAY, MANGOSUTHU HIGHWAY M4(SOUTHERN FREEWAY), HIMALAYS OFF RAMP INTO SERVICES ROAD RIGHT INTO DURANTA ROAD, LEFT INTO TARA ROAD, INTO GRAY'S INN ROAD AND PROCEED RIGHT INTO TARA ROAD INTO WESLEY ROAD, LEFT INTO LIGHT HOUSE ROAD, LEFT INTO BLUFF ROAD (M16), AND PROCEED TO SOUTH COAST ROAD, LEFT INTO SOUTH COAST ROAD RIGHT INTO MANGOSUTHU HIGHWAY AND PROCEED TO THE STARING POINT AS PER FORWARD ROUTE IN REVERSE.CONDITION: NO PICKING UP OF PASSENGERS ALONG THE ROUTE OTHER THEN THOSE DESTINED FOR UMLAZI.

12.4 220BG92202JB00192419 - CORNER OF NQWELE ROAD AND UKHOZI ROAD UMLAZI STATION – JACOBS

FROM THE CORNER OF NGWELE ROAD AND UKHOZI ROAD (UMLAZI STATION) ALONG NGQWELE ROAD LEFT INTO ROAD NO 804, INTO ZIHLAHLA ROAD, RIGHT INTO UKHOZI ROAD, LEFT INTO MANGOSUTHU HIGHWAY AND PROCEED TO CORNER OF ROAD NO 1202 AND MANGOSUTHU HIGHWAY (EZINDONGENI) OFFLOAD AND LOAD, INTO MANGOSUTHU HIGHWAY, M4(SOUTHERN FREEWAY), HIMALAYAS ROAD OFF RAMP, RIGHT INTO DURANTA ROAD, LEFT INTO LANSDOWNE ROAD, RIGHT INTO LEWICK ROAD, LEFT INTO CHAMBERLAIN ROAD, LEFT INTO BLUFF ROAD, LEFT INTO SOUTH

COAST ROAD AND RETURN ALONG THE SAME ROUTE.

11.B. JACOBS VIA WEMA: MANGOSUTHU HIGHWAY, SOUTH COASTS ROAD, RIGHT INTO HIMALAYAS ROAD AND CONTINUE AS PER ROUTE (A) ABOVE.

12.5 220BG92206RK00192420 - CORNER OF NQWELE ROAD AND UKHOZI ROAD UMLAZI STATION - PINETOWN

FROM THE CORNER OF NGWELE ROAD AND UKHOZI ROAD (UMLAZI STATION) ALONG UKHOZI ROAD, LEFT INTO MAGOSUTHU HIGHWAY AND PROCEED TO CORNER OF ROAD 1202 AND MANGOSUTHU HIGHWAY(EZINDONGENI) OFF LOAD AND LOAD, MANGOSUTHU HIGHWAY, N2 FREEWAY, N3 (WESTERN FREEWAY), M13, LEFT INTO EDEN ROAD OFF RAMP, RIGHT INTO STAPLETON ROAD, LEFT INTO OLD MAIN ROAD, RIGHT INTO ESCOM ROAD, LEFT INTO SHEPSTONE ROAD, RIGHT INTO CROMPTON ROAD, RIGHT INTO HILL STREET AND PROCEED TO TAXI RANK AND RETURN ALONG THE SAME ROLLEF IN REVERSE

12.6 220BG9220BG500192407 - CORNER OF NGQWELE ROAD AND UKHOZI ROAD UMLAZI STATION - EMAWELENI

FROM CORNER OF NGQWELE ROAD AND UKHOZI ROAD (UMLAZI STATION) ALONG NGQWELE ROAD LEFT INTO ROAD 804 INTO ZIHLAHLA ROAD RIGHT INTO UKHOZI ROAD LEFT INTO MANGOSUTHU HIGHWAY AND PROCEED TO CORNER OF ROAD 1202 AND MANGOSUTHU HIGHWAY (EZINDONGENI) OFF LOAD AND LOAD TURN LEFT INTO ROAD NO 2003 AND PROCEED TO EMAWELENI AND RETURN TO UMLAZI STATION ALONG OF THE ROUTES RELOW

12.7 220BG9220BG600192409 - CORNER OF NGQWELE ROAD AND UKHOZI ROAD UMLAZI STATION - EZIMBUZINI

FROM THE CORNER OF NGWELE ROAD AND UKHOZI ROAD (UMLAZI STATION) ALONG NGQWELE ROAD RIGHT INTO MANGOSUTHU HIGHWAY LEFT INTO JOSAIH DIAMINI ROAD, INTO ROAD NO 1102 LEFT INTO ROAD NO 1103 RIGHT INTO MANGOSUTHU HIGHWAY AND PROCEED TO EZINDONGENI OFF LOAD AND LOAD TURN RIGHT INTO VENI YENI ROAD INTO ROAD NO 12 INTO OLD SOUTH COAST ROAD TO REUNION STATION TO DROP OFF PASSENGERS AND RETURN ALONG OLD SOUTH COAST ROAD INTO ROAD NO 12 AND PROCEED TO EZIMBUZINI TAXI RANK.

12.8 220BG921004R00192410 - CORNER OF NQWELE ROAD AND UKHOZI ROAD UMLAZI STATION - DURBAN (PINE STREET TAXI RANK).

FROM THE CORNER OF NGWELE ROAD AND UKHOZI ROAD (UMLAZI STATION) ALONG UKHOZI ROAD RIGHT INTO MANGOSUTHU HIGHWAY LEFT INTO JOSIAH DLAMINI ROAD RIGHT INTO MPEVU ROAD LEFT INTO ROAD NO 108075 AND RETURN LEFT TO MPEVU ROAD LEFT INTO SOQALABA AVENUE INTO SIQANDU ROAD AND RETURN ALONG SINQANDU INTO SOQALABA AVENUE RIGHT INTO MPEVU ROAD RIGHT INTO ROAD NO 1002 LEFT INTO ROAD 1103 RIGHT INTO MANGOSUTHU HIGHWAY AND PROCEED TO EZINDONDENI OFF LOAD AND LOAD TURN INTO THE M4 RIGHT INTO WEST STREET. FIELD STREET TO PINE TAXI RANK.

12.8



# **GAZETTE**

LGKZNG43-2023-JAN

**REGION: ALL** 

Application Number: Applicant: S DLAMINI ID NO. 740709581208 Association: UMZIMK		2)	Gazette Number: LGKZNG43-2023-JAN	
ID NO. 740709581208				
	7 HULU TAXI OWNERS ASSOCIATION	4)	Applicant Address: P O BOX 98652 UMZIMKHULU 3297	
Existing Licence Hold ID NO. NOT APPLICA	ler: NOT APPLICABLE BLE	6)	Existing Licence Holder Address: NOT APPLICABLE	
Type of application:	IEW OPERATING LICENCE	8)	Operating Licence Number: NOTAVAILABLE	
Vehicle Type: MINIBU	S	10)	1 X 15 (SEATED) + 0 (STANDING)	
Region: HARRY GWA	LA			
CLYDESDALE PROCEI RIGHT TO RIETVLEI TO TURN LEFT AT MAGAL	ED AND PASS IBISI TOWNSHIP PROCEED AND IXI RANK AND HOSPITAL THERE ARE DROP-OF ELA JOIN N2 DROP -OFF AND PICK-UPS PROCE	PASS RIETVLEI F AND PICK-UP EED AND TURN	I SECONDARY SENIOR SECONDARY SCHOOL PROCEED AND TURN 'S RETURN BACK AND TURN RIGHT JOIN R56 PROCEED ABND RIGHT JOIN MARCHISON STREET AND CROSS MASGRAVE	
PROCEED AND PASS	RIETVLEI LOCATION PROCEED AND PASS NGC	QUMARHENI JU	CTION PROCEED AND TURN RIGHT JOIN R56, PASS WIMPY	
3100LL2100D510047050 - UMZIMKULU TO MATATIELE FROM UMZIMKULU TAXI RANK TURN RIGHT JOIN R56 PASS CLYDESDALE PROCEED AND PASS IBISI TOWNSHIP, RIETVLEI LOCATION PROCEED AND TURN RIGHT JOIN R56 PASS WIMPY, PROCEED JOIN HOPE STREET PROCEED AND TURN LEFT JOIN R56 PASS CEDAVILLE PROCEED AND TURN RIGHT JOIN MARKET STREET TO MATATIELE TAXI RANK AND RETURN ON THE SAME ROUTE.				
3100LL22068T10047952 - UMZIMKULU - PIETERMARITZBURG  FROM UMZIMKHULU TAXI RANK TURN LEFT JOIN R56 PASS IXOPO PROCEED AND PASS RICHMOND PROCEED AND PASS THORNVILLE PROCEED AND JOIN ALEXANDER PROCEED TURN LEFT JOIN CHIEF ALBERT STREET PROCEED TURN RIGHT JOIN LANGALIBALELE STREET PROCEED TURN LEFT JOIN BOSCHOF TURN LEFT TO SHOPRITE PIETERMARITZBURG TAXI RANK AND RETURN ON THE SAME ROUTE.				
UMZIMKHULU TAXI RA N3 PASS CAMPERDOV ROAD PROCEED JOIN	NK TURN LEFT JOIN R56 PROCEED PASS IXOP VN PASS MARIAN HILL TOLL PLAZA PROCEED A M31 OLD MAIN ROAD (DROP OFF) AND PROCE	AND TURN LEFT ED AND TURN I	TTO M1 RICHMOND ROAD OFF RAMP TURN LEFT TO RICHMOND RIGHT TO CROMPTON ROAD TURN LEFT TO M13 PROCEED AND	
JOIN N3 TAKE M13 OF LEFT TO M13 JOIN N3	F RAMP PROCEED ON M13 TURN LEFT TO M31 PROCEED TURN RIGHT TO BEREA ROAD JOIN '	OLD MAIN ROA	AD (DROP OFF PROCEED AND TURN RIGHT TO CROMPTON TURN	
MARIAN HILL, PASS CA	MPER DOWN TURN LEFT TO UMLAAS ROAD TU			
3100LL3100Ll10047063	- UMZIMKULU - UMTATA			
RIETVLEI LOCATION A THERE ARE DROP OF	ND HOSPITAL PROCEED AND TURN LEFT JOIN FS PROCEED AND PASS TSOLO BRANCH PROC	N2 PASS MT. A	YLIFF PASS MT. FRERE. THERE ARE DROP OFFS, PASS QUMBU. RTH CREST CROSS UMTATA BRIDGE PROCEED AND TURN RIGHT.	
3100LL3100LL0004795	6 - UMZIMKULU - RIETVLEI			
PICK-UPS PASS STRA KWAZULU AND SLOVA MATUGULU BRIDGE,T & PICK-UPS) PROCEE PICKUPS) PROCES & PICK-UPS) PROCES ERHAWUKA BRANCH	L HOEK BRANCH (DROP-OFF & PICK-UPS) PROC S (DROP-OFFS & PICK-UPS) PROCESS TO DUZ O MLOZANA (DROP-OFFS &PICK-UPS) PROCEE D & CROSS ELUCINGWENI BRIDGE TO KOKSHI O KWANKOSI STOP (DROP-OFFS & PICK-UPS) I S AND PASS KWANOBILA SCHOOL & RIETVLEI J FURN RIGHT TAXI RANK AND RETURN ON THE	CEED TO ELUTI E & S.DAMOYI <sup>*</sup> D AND CROSS LL STOP (DROF PROCESS & PA I.S.S. PROCEED SAME ROUTE.	HUMENI THERE ARE (DROP-OFFS & PICK UPS) PROCESS TO THERE ARE (DROP-OFFS & PICK-UPS) PROCEED AND CROSS IBISI LOCATION TO ESIMPINTSHWENI & ESIHLAHLENI (DROP-OFFS P-OFF & PICKUPS) PROCEED TO KWANKOSI STOP (DROP-OFF & ISS GRAVE YARD TO PHOLAPAKI & MAHOBE BRANCH (DROP-OFFS DAND CROSS DONKERHOEK BRIDGE & PASS BRIDGE PASS	
	Vehicle Type: MINIBU Region: HARRY GWA  3100LL21007710047953 CLYDESDALE PROCEE RIGHT TO RIETVLEI TA TURN LEFT AT MAGAL STREET PROCEED AND 3100LL21009Z10047056 PROCEED AND JOIN H 3100LL2100DS10047056 FROM UMZIMKULU TA TURN RIGHT JOIN RS6 JOIN MARKET STREET 3100LL22068T10047952 FROM UMZIMKHULU TA JOIN ALEXANDER PRO JOIN BOSCHOF TURN 3100LL2206LS10047063 UMZIMKHULU TAXI RA N3 PASS CAMPERDOV ROAD PROCEED JOIN TURN RIGHT TO BERE PINETOWN ALTERNAT JOIN N3 TAKE M13 OFI LEFT TO M13 JOIN N3 THEATRE LANE TAXI FA 3100LL3100L10047063 FROM UMZIMKHULU TAXI RA 3100LL3100L110047063 FROM UMZIMKHULU TAXI RA 3100LL3100L100047956 FROM UMZIMKHULU TAXI RA 3100LL3100L100047956 FROM UMZIMKHULU TAXI RA 3100LL3100L100047956 FROM UMZIMKHULU TAXI RA 3100LL3100LL000047956 FROM UMZIMKHULU TAXI RA 4100LL3100LL000047956 FROM UMZIMKHULU TAXI RA 100LL3100LL000047956	CLYDESDALE PROCEED AND PASS IBISI TOWNSHIP PROCEED AND RIGHT TO RIETVLEI TAXI RANK AND HOSPITAL THERE ARE DROP-OF TURN LEFT AT MAGALELA JOIN N2 DROP -OFF AND PICK-UPS PROCE STREET PROCEED AND TURN LEFT JOIN FIELD STREET TO HARDING 3100LL21002710047056 - FROM UMZIMKULU TAXI RANK TURN RIGHT PROCEED AND PASS RIETVLEI LOCATION PROCEED AND PASS NGC PROCEED AND PASS RIETVLEI LOCATION PROCEED AND PASS NGC PROCEED AND JOIN HOPE STREET TURN RIGHT JOIN DOWER STREET TURN RIGHT JOIN DOWER STREET TURN RIGHT JOIN TOWN THE FROM UMZIMKULU TAXI RANK TURN RIGHT JOIN R56 PASS CLYDEST TURN RIGHT JOIN R56 PASS WIMPY, PROCEED JOIN HOPE STREET P JOIN MARKET STREET TO MATATIELE TAXI RANK AND RETURN ON T 3100LL22068T10047952 - UMZIMKULU - PIETERMARITZBURG FROM UMZIMKHULU TAXI RANK TURN LEFT JOIN R56 PASS IXOPO PI JOIN ALEXANDER PROCEED TURN LEFT JOIN CHIEF ALBERT STREET JOIN ADSCHOF TURN LEFT TO SHOPRITE PIETERMARITZBURG TAXI 3100LL2206LS10047062 - UMZIMKHULU TO DURBAN UMZIMKHULU TAXI RANK TURN LEFT JOIN R56 PROCEED PASS IXOP N3 PASS CAMPERDOWN PASS MARIAN HILL TOLL PLAZA PROCEED ROAD PROCEED JOIN M31 OLD MAIN ROAD (DROP OFF) AND PROCE TURN RIGHT TO BEREA ROAD JOIN WEST STREET AND TURN LEFT TO M31 LEFT TO M31 DIN N3 TAKE M13 OFF RAMP PROCEED ON M13 TURN LEFT TO M31 LEFT TO M31 JOIN N3 PROCEED TURN RIGHT TO BEREA ROAD JOIN THEATRE LANE TAXI RANK.  RETURN ROUTE:FROM THEATRE LANE TAXI RANK JOIN WEST STREEM MARIAN HILL, PASS CAMPER DOWN TURN LEFT TO UMLAAS ROAD TUMZIMKULU TAXI RANK.  3100LL3100L110047063 - UMZIMKULU - UMTATA  FROM UMZIMKULU TAXI RANK TURN RIGHT JOIN R56 PASS CLYDESE MARIAN HILL, PASS CAMPER DOWN TURN LEFT TO UMLAAS ROAD TUMZIMKHULU TAXI RANK.  3100LL3100L100047956 - UMZIMKULU - RIETVLEI  FROM UMZIMKHULU TAXI RANK TURN RIGHT JOIN R56 PASS CLYDESE RIETVLEI LOCATION AND HOSPITAL PROCEED AND TURN LEFT JOIN THERE ARE DROP OFFS PROCEED AND PASS TSOLO BRANCH PROCED JOIN EAGLE STREET TO UMTATA MAIN TAXI RANK AND RETURN ON THE PROCEUD SHAS STREET TO UMTATA MAIN TAXI RANK AND RETURN ON THE PROCEUD SHORD SHORL SHORL SHORL SHORL SHORE	Vehicle Type: MINIBUS  Region: HARRY GWALA  3100LL21007710047955 - FROM UMZIMKULU TO DESTINATION: HARDING FROM UMZ CLYDESDALE PROCEED AND PASS IBISI TOWNSHIP PROCEED AND PASS RIETYLE RIGHT TO RIETYLEI TAXI RANK AND HOSPITAL THERE ARE DROP-OFF AND PICK-UP TURN LEFT AT MAGALELA JOIN N2 DROP-OFF AND PICK-UP SPROCEED AND TURN STREET PROCEED AND TURN LEFT ADDIN PROCEED AND TURN LEFT ADDIN HOPE STREET TO HARDING TAXI RANK AND HOSPITAL THERE ARE DROP-OFF AND PICK-UP STREET PROCEED AND TURN LEFT JOIN FIELD STREET TO HARDING TAXI RANK AND STREET PROCEED AND TURN LEFT JOIN HELD STREET TO HARDING TAXI RANK AND STREET PROCEED AND PASS RIETYLEI LOCATION PROCEED AND PASS NIGQUIMARHENI JU PROCEED AND PASS RIETYLEI LOCATION PROCEED AND PASS NIGQUIMARHENI JU PROCEED AND JOIN HOPE STREET TO KOKSTA STREET TO MATATIELE FROM UMZIMKULU TAXI RANK TURN RIGHT JOIN R56 PASS CLYDESDALE PROCEED TURN RIGHT JOIN R56 PASS WIMPY, PROCEED JOIN HOPE STREET PROCEED AND JOIN MARKET STREET TO MATATIELE TAXI RANK AND RETURN ON THE SAME ROU 3100LL22068T10047952 - UMZIMKULU - PIETERMARITZBURG  FROM UMZIMKHULU TAXI RANK TURN LEFT JOIN R56 PASS IXOPO PROCEED AND FJOIN ALEXANDER PROCEED TURN LEFT JOIN CHIEF ALBERT STREET PROCEED AND JOIN BOSCHOF TURN LEFT TO SHOPRITE PIETERMARITZBURG TAXI RANK AND RETURN ON THE SAME ROU MAZIMKHULU TAXI RANK TURN LEFT JOIN R56 PASS IXOPO PASS RICHM N3 PASS CAMPERDOWN PASS MARIAN HILL TOLL PLAZA PROCEED AND TURN LEFT ROAD PROCEED JOIN M31 OLD MAIN ROAD (DROPO OFF) AND PROCEED AND TURN LEFT TO BROOK ROAD PROCEED JOIN M31 OLD MAIN ROAD (DROPO OFF) AND PROCEED AND TURN LEFT TO M31 OLD MAIN ROAD (DROPO OFF) AND PROCEED AND TURN LEFT TO M31 OLD MAIN ROAD (DROPO OFF) AND PROCEED AND TURN LEFT TO M31 OLD MAIN ROAD (DROPO OFF) AND PROCEED AND TURN LEFT TO M31 OLD MAIN ROAD (DROPO OFF) AND PROCEED AND TURN LEFT TO M31 OLD MAIN ROAD (DROPO OFF) AND PROCEED AND TURN LEFT TO M31 OLD MAIN ROAD (DROPO OFF) AND PROCEED AND TURN LEFT TO M31 OLD MAIN ROAD (DROPO OFF) AND PROCEED AND TURN LEFT TO M31 OLD MAIN ROAD (DROPO OFF) AND TURN LEFT	

3100Ll3100O500047954 - FROM UMZIMKHULU TAXI RANK TURN LEFT JOIN R56 PROCEED AND PASS CARISBROOK STATION PROCEED AND PASS AND HOPEWELL BRANCH AND TURN LEFT JOIN MARGARET STREET PASS IXOPO HIGH SCHOOL PROCEED AND PASS KFC AND TURN RIGHT TO IXOPO TAXI RANK AND RETURN ONTHE ROUTE.

N.B:THERE ARE PICK-UPS AND DROP-OFFS ALONG THE WAY.



LGKZNG43-2023-JAN

**REGION: ALL** 

1) Application Number: APP0149173

3) Applicant: Z CHAMANE ID NO. 7402281038084

Association: M.N.R (UMLAZI WEST) TAXI ASSOCIATION

5) Existing Licence Holder: NOT APPLICABLE

**ID NO.** NOT APPLICABLE

7) Type of application: NEW OPERATING LICENCE

9) Vehicle Type: MINIBUS TAXI

11) Region: NINGIZMU 2

2) Gazette Number: LGKZNG43-2023-JAN

4) Applicant Address:

LOT 11024 HAMMONDS FARM WATERLOO VERULUM 4319

6) Existing Licence Holder Address:

NOT APPLICABLE

8) Operating Licence Number: LGKZN1203000891

10) 1 X 9-16 (SEATED) + 0 (STANDING)

12.1 220BG92206LS00192412 - CORNER OF NGQWELE ROAD AND UKHOZI ROAD UMLAZI STATION? DURBAN (ALTERNATIVE).

FROM THE CORNER OF NGWELE ROAD AND UKHOZI ROAD (UMLAZI STATION) ALONG NGQWELE ROAD LEFT INTO MANGOSUTHU HIGHWAY RIGHTR INTO ROAD 1403, INTO ROAD 1203, RIGHT INTO ROAD NO 1204 AND PROCEED TO EZINDONGENI OFF LOAD AND LOAD LEFT INTO MANGOSUTHU HIGHWAY INTO M4 INTO WEST STREET RIGHT INTO TO POINT ROAD, RIGHT INTO BAY TERRACE, RIGHT INTO SHEPTONE STREET, LEFT INTO PINE STREET TO PINE STREET OR UNIVERSITY AVENUE TAXI RANK, LOAD AND RETURN IN REVERSE.

12.2 220BG92202JH00192415 - CORNER OF NOWELE ROAD AND UKHOZI ROAD UMLAZI STATION - CLAIRWOOD.

FROM THE CORNER OF NGWELE ROAD AND UKHOZI ROAD (UMLAZI STATION) ALONG NGQWELE ROAD INTO ROAD 1103, RIGHT INTO SIMELANE BOAD INTO MUGARE ROAD, RIGHT INTO SOLITH SPINAL ROAD PROCEED TO LIMI AZI CC

RETURN ALONG SOUTH SPINAL ROAD, LEFT INTO MUGABE ROAD INTO SIMELANE ROAD, RIGHT INTO ROAD NO 1103, LEFT INTO ROAD NO 1103, LEFT INTO ROAD 1204 AND PROCEED TO EZINDONGENI OFF LOAD AND LOAD. INTO MANGOSUTHU HIGHWAY, LEFT INTO OLD SOUTH COAST ROAD, LEFT INTO PENDLEBURY ROAD, RIGHT INTO LEICHESTER ROAD, LEFT INTO KENYON HOWDEN ROAD, RIGHT IONTO MONCLAIR ROAD, RIGHT INTO WOOD ROAD, INTO ROLAND CHAMPAN DRIVE, RETURN IN REVERSE.

12.3 220BG9220BGC00192418 - CORNER OF NGQWELE ROAD AND UKHOZI ROAD UMLAZI STATION - BLUFF.

FROM THE CORNER OF NGWELE ROAD AND UKHOZI ROAD (UMLAZI STATION) ALONG NGQWELE ROAD LEFT INTO MANGOSUTHU HIGHWAY, LEFT INTO ROAD NO 403 RIGHT INTO VENI YENI ROAD, RIGHT INTO SOLOMON MAHLANGU ROAD, LEFT INTO MANGOSUTHU HIGHWAY, MANGOSUTHU HIGHWAY M4(SOUTHERN FREEWAY), HIMALAYS OFF RAMP INTO SERVICES ROAD RIGHT INTO DURANTA ROAD, LEFT INTO TARA ROAD, INTO GRAY'S INN ROAD AND PROCEED RIGHT INTO TARA ROAD INTO WESLEY ROAD, LEFT INTO LIGHT HOUSE ROAD, LEFT INTO BLUFF ROAD (M16), AND PROCEED TO SOUTH COAST ROAD, LEFT INTO SOUTH COAST ROAD RIGHT INTO MANGOSUTHU HIGHWAY AND PROCEED TO THE STARING POINT AS PER FORWARD ROUTE IN REVERSE.CONDITION: NO PICKING UP OF PASSENGERS ALONG THE ROUTE OTHER THEN THOSE DESTINED FOR UMLAZI.

12.4 220BG92202JB00192419 - CORNER OF NQWELE ROAD AND UKHOZI ROAD UMLAZI STATION – JACOBS

FROM THE CORNER OF NGWELE ROAD AND UKHOZI ROAD (UMLAZI STATION) ALONG NGQWELE ROAD LEFT INTO ROAD NO 804, INTO ZIHLAHLA ROAD, RIGHT INTO UKHOZI ROAD, LEFT INTO MANGOSUTHU HIGHWAY AND PROCEED TO CORNER OF ROAD NO 1202 AND MANGOSUTHU HIGHWAY (EZINDONGENI) OFFLOAD AND LOAD, INTO MANGOSUTHU HIGHWAY, M4(SOUTHERN FREEWAY), HIMALAYAS ROAD OFF RAMP, RIGHT INTO DURANTA ROAD, LEFT INTO LANSDOWNE ROAD, RIGHT INTO LERWICK ROAD, LEFT INTO CHAMBERLAIN ROAD, LEFT INTO BLUFF ROAD, LEFT INTO SOUTH

COAST ROAD AND RETURN ALONG THE SAME ROUTE.

11.B. JACOBS VIA WEMA: MANGOSUTHU HIGHWAY, SOUTH COASTS ROAD, RIGHT INTO HIMALAYAS ROAD AND CONTINUE AS PER ROUTE (A) ABOVE.

12.5 220BG92206RK00192420 - CORNER OF NQWELE ROAD AND UKHOZI ROAD UMLAZI STATION - PINETOWN

FROM THE CORNER OF NGWELE ROAD AND UKHOZI ROAD (UMLAZI STATION) ALONG UKHOZI ROAD, LEFT INTO MAGOSUTHU HIGHWAY AND PROCEED TO CORNER OF ROAD 1202 AND MANGOSUTHU HIGHWAY(EZINDONGENI) OFF LOAD AND LOAD, MANGOSUTHU HIGHWAY, N2 FREEWAY, N3 (WESTERN FREEWAY), M13, LEFT INTO EDEN ROAD OFF RAMP, RIGHT INTO STAPLETON ROAD, LEFT INTO OLD MAIN ROAD, RIGHT INTO ESCOM ROAD, LEFT INTO SHEPSTONE ROAD, RIGHT INTO CROMPTON ROAD, RIGHT INTO HILL STREET AND PROCEED TO TAXI RANK AND RETURN ALONG THE SAME ROLLTE IN REVERSE

12.6 220BG9220BG500192407 - CORNER OF NGQWELE ROAD AND UKHOZI ROAD UMLAZI STATION - EMAWELENIN

FROM CORNER OF NGQWELE ROAD AND UKHOZI ROAD (UMLAZI STATION) ALONG NGQWELE ROAD LEFT INTO ROAD 804 INTO ZIHLAHLA ROAD RIGHT INTO UKHOZI ROAD LEFT INTO MANGOSUTHU HIGHWAY AND PROCEED TO CORNER OF ROAD 1202 AND MANGOSUTHU HIGHWAY (EZINDONGENI) OFF LOAD AND LOAD TURN LEFT INTO ROAD NO 2003 AND PROCEED TO EMAWELENI AND RETURN TO UMLAZI STATION ALONG OF THE ROLLTES BELOW

12.7 220BG9220BG600192409 - CORNER OF NGQWELE ROAD AND UKHOZI ROAD UMLAZI STATION - EZIMBUZINI

FROM THE CORNER OF NGWELE ROAD AND UKHOZI ROAD (UMLAZI STATION) ALONG NGQWELE ROAD RIGHT INTO MANGOSUTHU HIGHWAY LEFT INTO JOSAIH AD LAMINI ROAD, INTO ROAD NO 1102 LEFT INTO ROAD NO 1103 RIGHT INTO MANGOSUTHU HIGHWAY AND PROCEED TO EZINDONGENI OFF LOAD AND LOAD TURN RIGHT INTO VENI YENI ROAD INTO ROAD NO 12 INTO OLD SOUTH COAST ROAD TO REUNION STATION TO DROP OFF PASSENGERS AND RETURN ALONG OLD SOUTH COAST ROAD INTO ROAD NO 12 AND PROCEED TO EZIMBUZINI TAXI RANK.

12.8 220BG921004R00192410 - CORNER OF NQWELE ROAD AND UKHOZI ROAD UMLAZI STATION - DURBAN (PINE STREET TAXI RANK).

FROM THE CORNER OF NGWELE ROAD AND UKHOZI ROAD (UMLAZI STATION) ALONG UKHOZI ROAD RIGHT INTO MANGOSUTHU HIGHWAY LEFT INTO JOSIAH DLAMINI ROAD RIGHT INTO MPEVU ROAD LEFT INTO ROAD NO 108075 AND RETURN LEFT TO MPEVU ROAD LEFT INTO SOQALABA AVENUE INTO SIQANDU ROAD AND RETURN ALONG SINQANDU INTO SOQALABA AVENUE RIGHT INTO MPEVU ROAD RIGHT INTO ROAD NO 1002 LEFT INTO ROAD 1103 RIGHT INTO MANGOSUTHU HIGHWAY AND PROCEED TO EZINDONDENI OFF LOAD AND LOAD TURN INTO THE M4 RIGHT INTO WEST STREET. FIELD STREET TO PINE TAXI RANK.



LGKZNG43-2023-JAN

**REGION: ALL** 

Application Number: APP0149174 1)

3) Applicant: TB HADEBE ID NO. 5507015434086

Association: ESTCOURT DISTRICT TAXI ASSOCIATION

Existing Licence Holder: NOT APPLICABLE 5)

**ID NO.** NOT APPLICABLE

Type of application: NEW OPERATING LICENCE 7)

Vehicle Type: MINIBUS 9)

Region: UTHUKELA 11)

Gazette Number: LGKZNG43-2023-JAN 2)

4) Applicant Address: .. O BOX 793 **ESTCOURT** 

**Existing Licence Holder Address:** 6) NOT APPLICABLE

8) **Operating Licence Number: NOTAVAILABLE** 

1 X 15 (SEATED) + 0 (STANDING) 10)

12.1 2202EK2202EN00050211 - WEMBEZI TO ESCOURT

> FROM APPROVED TAXI RANK IN WEMBEZI TO APPROVED TAXI RANK IN ESCOURT AND WEMBEZI RANK, INTO LONGHOMES, MAHHASHINI, KHWEZI, V. Q. DEPO, FIVE ROOM, NKWEZELA, TURN LEFT TO LOCKSLOY, NEWLANDS, LOADING AND OFFLOADING AND TURN INTO C SECTION LOADING AND OFFLOADING TURN RIGHT INTO P29 NTABAMHLOPHE ROAD INTO MARTIN ROAD, HELLET ROAD, CONNOR STREET AND TURN LEFT INTO ALEXANDRA STREET INTO TAXI RANK, OFFLOADING AND LOADING AND RETURN ALONG THE FORWARD ROUTE IN REVERSE.

ALTERNATIVE ROUTE

FROM P29 NTABAMHLOPHE ROAD, INTO HARRY MILLER ROAD, SUBWAY ROAD, ALBERT STREET, PHILLIP STREET, AND TURN RIGHT INTO ALEXANDRA STREET INTO TAXI RANK. OFFLOADING, LOADING AND RETURN THE FORWARD ROUTE IN REVERSE.

SETTING DOWN AND PICKING UP PASSENGERS:

1. BACON FACTORY ROAD R103 INTO CONNOR STREET INTO ALEXANDRA STREET INTO TAXI RANK.

2. NARROWTEX INTO LOSKOP ROAD.
3. MASONITE INTO BROOMCLIFFE ROAD.
4. MASONITE INTO BANK ROAD.

5. MOSAIC INTO BANK ROAD.

2202EN2202DR10050199 - HLATHIKHULU TO MOOI RIVER 12.2

> FROM HLATHIKHULU TAXI RANK, INTO P169, PROCEED TO P1-7, INTO K. P. X. 0088 MOOI RIVER TAXI RANK AND RETURN ALONG THE FORWARD ROUTE IN REVERSE.

12.3 2202EN2202EN00050177 - CHARTER: FROM ESTCOURT TAXI RANK TO POINT WITHIN THE PROVINCE KZN ONLY. NO PICKING OR SETTING DOWN OF PASSENGERS EN ROUTE.

12.4

2202EN2202EN00050181 - CORNFIELDS TO ESCOURT FROM APPROVED TAXI RANK IN CORNFIELDS ALONG D489 LEFT INTO R74, LEFT INTO R103, INTO LORNE STREET, INTO HARDING STREET, INTO ALEXANDRA STREET TO APPROVED TAXI RANK IN ALEXANDRA STREET AND RETURN ALONG THE FORWARD ROUTE IN REVERSE (SUBJECT TO RESTRICTION NUMBER 5, PICKING UP AND SETTING DOWN ENROUTE).

ALTERNATIVE ROUTE

FROM APPROVED TAXI RANK IN FRERE, TURN RIGHT INTO R103, INTO LORNE STREET, INTO HARDING STREET, TURN INTO ALEXANDRA STREET INTO APPROVED TAXI RANK IN ALEXANDRA STREET AND RETURN ALONG FORWARD ROUTE IN REVERSE.
SETTING DOWN AND PICKING UP PASSENGERS.

1. BACON FACTORY ROAD R103 INTO CONNOR STREET INTO ALEXANDRA STREET INTO TAXI RANK. 2. NARROWTEX INTO LOSKOP ROAD.

3. MASONITE INTO BROOMCLIFFE ROAD. MASONITE INTO BANK ROAD.

5. MOSAIC INTO BANK ROAD.

12.5

2202EN2002EN20050182 - DUTCH GOODHOME - ESTCOURT
FROM APPROVED TAXI RANK IN D1246, DUTCH GOODHOME TURN RIGHT TO P29 LOADING TOWARDS ESCOURT PASS UMTSHEZI HIGH SCHOOL,
PROCEED ALONG P29 OFFLOADING, PASS SHAYAMOYA, NEWLANDS, LOCKSLOY, WEMBEZI TOWNSHIP ALONG P29 INTO MARTIN ROAD, HELLET
ROAD, RICHMOND ROAD, CONNOR STREET, TURN LEFT TO ALEXANDRA STREET INTO TAXI RANK OFFLOAD AND LOAD AND RETURN ALONG FORWARD ROUTE IN REVERSE.

ALTERNATIVE ROUTE

FROM P29 INTO HARRY MILLER ROAD, ALBERT STREET, INTO PHILLIP STREET AND ALONG ALEXANDRA STREET, INTO TAXI RANK.

2202EN2202EN00050183 - ESTCOURT TO MABHALONINI 12.6

FROM APPROVED TAXI RANK IN MABHALONINI, INTO AND ALONG R103, INTO DRUMMOND ROAD, LEFT INTO ALBERT STREET, RIGHT INTO PHILLIP STREET, INTO ALEXANDRA STREET, INTO ALEXANDRA STREET TAXI RANK AND RETURN ALONG THE FORWARD ROUTE IN REVERSE.

2202EN2202EN00050184 - ESIGODLWENI TO ESTCOURT 12.7

FROM APPROVED TAXI RANK IN ESIGODLWENI, INTO R17, INTO AND ALONG R103, INTO LORNE STREET, INTO HARDING STREET, INTO ALEXANDRA STREET, INTO ALEXANDRA TAXI RANK AND RETURN ALONG FORWARD ROUTE IN REVERSE.



LGKZNG43-2023-JAN

**REGION: ALL** 

#### 12.8 2202EN2202EN00050198 - HLATHIKHULU TO ESCOURT

FROM APPROVED TAXI RANK IN HLATHIKHULU INTO C1326, INTO P391, ALONG D1240, PROCEED ALONG P28-9 VIA NHLALAKAHLE NTABAMHLOPHE POLICE STATION, TURN TO P29 LOADING ALONG THE ROUTE UP DUTCH GOODHOME, OFFLOADING ONLY ALONG P29 INTO MARTIN ROAD, HELLET ROAD, RICHMOND ROAD, CONNOR STREET, TURN LET INTO ALEXANDRA STREET INTO TAXI RANK ESCOURT AND RETURN ALONG FORWARD ROUTE IN REVERSE.

SROM APPROVED TAXI RANK IN HLATHIKHULU P170, INTO R103, INTO DRUMMOND ROAD, INTO ALBERT STREET INTO HARDING STREET, INTO ALEXANDRA STREET RANK ESCOURT, DIRECT AND RETURN

ONION TROM APPROVED TAXI RANK IN HLATHIKHULU P171 INTO R103, INTO P29, HARRY MILLER ROAD, SUBWAY ROAD, ALBERT STREET, PHILLIP STREET, ALONG ALEXANDRA STREET INTO TAXI RANK ESCOURT AND RETURN.

FROM APPROVED TAXI RANK IN HLATHIKHULU INTO P28 JOIN P379, PASSING KWADLAMINI, KWANDABA, JOIN P29, PROCEED TO HARRY MILLER ROAD, SUBWAY ROAD, INTO ALBERT STREET, PHILLIP STREET, ALEXANDRA STREET, INTO TAXI RANK ESCOURT. OFFLOADING, LOADING AND RETURN.

### SETTING DOWN AND PICKING UP PASSENGERS:

- 1. BACON FACTORY ROAD R103 INTO CONNOR STREET INTO ALEXANDRA STREET INTO TAXI RANK.
- 2. NARROWTEX INTO LOSKOP ROAD; 3. MASONITE INTO BROOMCLIFFE ROAD; 4. MASONITE INTO BANK ROAD; AND
- MOSAIC INTO BANK ROAD.

#### 2202EN2202EN00050201 - ESCOURT HOSTEL TO ESCOURT 12.9

FROM ESCOURT TAXI RANK INTO ALEXANDRA STREET, RIGHT INTO HARDING STREET, LEFT INTO ALBERT STREET, INTO EXTENSION ROAD, INTO DRUMMOND ROAD, LEFT INTO LORNE STREET, INTO R103, LEFT INTO KEMPS ROAD AND PROCEED TO THE HOSTEL TAXI RANK AND RETURN ALONG THE FORWARD ROUTE IN REVERSE

### 12.10

2202EN2202EN00050203 - ESTCOURT TO KWA-DLAMINI FROM APPROVED TAXI RANK IN KWA-DLAMINI INTO P379 LOADING AND OFFLOADING INTO EMTSHEZI HIGH SCHOOL AND TURN RIGHT INTO P29 NTABAMHLOPHE ROAD, OFFLOADING ONLY, PASS SHAYAMOYA, NEWLANDS, LOCKSLOY AND WEMBEZI, INTO MARTIN ROAD, HELLET ROAD, RICHMOND ROAD, CONNOR STREET, TURN LEFT INTO ALEXANDRA STREET INTO TAXI RANK AND RETURN THE FORWARD ROUTE IN REVERSE.

FROM P29 INTO HARRY MILLER ROAD, SUBWAY ROAD, ALBERT STREET, PHILLIP STREET, ALONG ALEXANDRA STREET INTO TAXI RANK OFFLOADING, LOADING AND RETURN.

FROM P29 INTO HARRY MILLER ROAD, SUBWAY ROAD, ALBERT STREET, PHILLIP STREET, ALONG ALEXANDRA STREET INTO TAXI RANK OFFLOADING, LOADING AND RETURN.

### 2202EN2202EN00050204 - MHUBHENLTO ESTCOURT 12.11

2202EN2202EN00050204 - MHUBHENI TO ESTCOURT
FROM MHUBHENI TAXI RANK INTO D1381 LOADING AND OFFLOADING ALONG THE WAY. PASS GREYSTONE, HILTON FARM, WEMBEZI OFFLOADING
AND TURN RIGHT INTO P29 NTABAMHLOPHE ROAD, OFFLOADING, INTO MARTIN ROAD, HELLET ROAD, RICHMOND ROAD, CONNOR STREET, AND
TURN LEFT INTO ALEXANDRA STREET INTO TAXI RANK AND RETURN ALONG THE FORWARD ROUTE IN REVERSE.
FROM MHUBHENI ALONG P17, DALTON, LOADING AND OFFLOADING ALONG THE WAY, PASS GREYSTONE, BLUE HAZE, INTO P29 NTABAMHLOPHE

ROAD, INTO MARTIN ROAD, HELLET ROAD, CONNOR STREET, AND TURN LEFT INTO ALEXANDRA STREET, INTO TAXI RANK, OFFLOADING, LOADING AND RETURN

FROM P29 INTO HARRY MILLER ROAD, RIGHT INTO SUBWAY ROAD, RIGHT INTO ALBERT STREET, LEFT INTO PHILLIP STREET, INTO ALEXANDRA STREET, INTO THE TAXI RANK AND RETURN.

FROM P29. INTO HARY MILLER ROAD, INTO SUBWAY ROAD,INTO ALBERT STREET INTO PHILLIPS STREET INTO ALEXANDRA STREET INTO TAXI RANK

AND RETURN

### 12.12 2202EN2202EN00050205 - MDWEBU TO ESCOURT

FROM APPROVED TAXI RANK IN NDWEBU INTO AND ALONG D1382, LEFT INTO P29, PASS EMTSHEZI HIGH SCHOOL, SHAYAMOYA, NEWLANDS, LOCHSLOY, WEMBEZI, INTO MARTIN ROAD, HELLET ROAD, RICHMOND ROAD, CONNOR STREET, LEFT INTO ALEXANDRA STREET, INTO TAXI RANK AND RETURN ALONG THE FORWARD IN REVERSE

### 12.13 2202EN2202EN00050206 - PHAPHAKHULU TO ESCOURT

FROM APPROVED TAXI RANK IN PHAPHAKHULU INTO SAGITTARIUS AVENUE. PHAPHAKHULUINTO R74. WEENEN ROAD AND LEET TO ESIGODI WENI LOADING AND OFFLOADING AND TURN RIGHT INTO R74, INTO R103, INTO LORNE STREET, INTO HARDING STREET AND TURN RIGHT INTO ALEXANDRA STREET INTO THE TAXI RANK, OFFLOADING, LOADING AND RETURN ALONG THE FORWARD ROUTE IN REVERSE.

### 12.14 2202EN2202EN00050207 - SHAYAMOYA TO ESCOURT

FROM APPROVED TAXI RANK IN KWA-XABA STORE, INTO BOSHI, INTO SHAYAMOYA A, INTO SHAYAMOYA B, RIGHT INTO P29, NTABAMHLOPHE ROAD, LOADING AND OFFLOADING, PASS SHAYAMOYA, NEWLANDS, LOCHSLOY, WEMBEZI, OFFLOADING ONLY, INTO MELLET ROAD, RICHMOND ROAD, CONNOR STREET, INTO ALEXANDRA STREET INTO THE TAXI RANK. OFFLOADING, LOADING AND RETURN ALONG THE FORWARD ROUTE IN REVERSE.

## ALTERNATIVE ROUTE

FROM P29 INTO HARRY MILLER ROAD, SUBWAY ROAD, ALBERT STREET, ALONG ALEXANDRA STREET INTO THE TAXI RANK AND RETURN ALONG THE FORWARD ROUTE IN REVERSE.

## SETTING DOWN AND PICKING UP PASSENGERS:

1.BACON FACTORY ROAD R103 INTO CONNOR STREET INTO ALEXANDRA

STREET INTO TAXI RANK.

2.NARROWTEX INTO LOSKOP ROAD.

3.MASONITE INTO BROOMCLIFFE ROAD.

4 MASONITE INTO BANK BOAD

5.MOSAIC INTO BANK ROAD



LGKZNG43-2023-JAN

**REGION: ALL** 

12.15

2202EN2202EN00050208 - ESTCOURT TO ESTCOURT
FROM APPROVED TAXI RANK IN MVUNDLWENI KWANDABA, MHLUNGWINI SCHOOL, A 1416, LOADING AND OFFLOADING INTO EMTSHEZI HIGH
SCHOOL, INTO P29, NTABAMHLOPHE ROAD, OFFLOADING ONLY PASS SHAYAMOYA, NEWLANDS, LOCKSLOY, WEMBEZ INTO A MARTIN ROAD. HELLET ROAD, RICHMOND ROAD, CONNOR STREET AND TURN LEFT INTO ALEXANDRA STREET INTO THE TAXI RANK, OFFLOADING AND LOADING AND RETURN ALONG THE FORWARD ROUTE IN REVERSE.

ROM P29 INTO HARRY MILLER ROAD, SUBWAY ROAD, ALBERT STREET ALONG ALEXANDRA STREET, INTO THE TAXI RANK, OFFLOADING, LOADING AND RETURN.

2202EN2202EN00050210 - SOBABILI TO ESCOURT

FROM APPROVED TAXI RANK IN SOBABILI, INTO AND ALONG D1241, LEFT INTO P29 NTABAMHLOPHE ROAD LOADING AND OFFLOADING. PASS EMTSHEZI HIGH SCHOOL, SHAYAMOYA, NEWLANDS, LOCHSLOY, WEMBEZI INTO MARTIN ROAD, HELLET ROAD, RICHMOND ROAD, CONNOR STREET, TURN LEFT INTO ALEXANDRA STREET INTO THE TAXI RANK AND RETURN ALONG THE FORWARD ROUTE IN REVERSE.

ALTRERANTIVE ROUTE

FROM P29 INTO HARRY MILLER ROAD, SUBWAY ROAD, ALBERT STREET, PHILLIP STREET ALONG ALEXANDRA STREET INTO THE TAXI RANK AND RETURN

SETTING DOWN AND PICKING UP PASSENGERS:

1.BACON FACTORY ROAD R103 INTO CONNOR STREET INTO ALEXANDRA

STREET INTO TAXI RANK.

2.NARROWTEX INTO LOSKOP ROAD.

3.MASONITE INTO BROOMCLIFFE ROAD.

4.MASONITE INTO BANK ROAD 5.MOSAIC INTO BANK ROAD.

12.17

2202EN2203BL10050215 - ESTCOURT TO ZWELISHA:
FROM APPROVED TAXI RANK IN ZWELITSHA LOCATION AND TURN LEFT INTO P29 NTABAMHLOPHE ROAD LOADING AND OFFLOADING ALONG THE
WAY. UP TO WEMBEZI, PROCEED ALONG P29, INTO MARTIN ROAD, HELLET ROAD, RICHMOND ROAD, CONNOR STREET ,TURN INTO ALEXANDRA STREET INTO TAXI RANK AND RETURN ALONG THE FORWARD ROUTE IN REVERSE.

12.18

KZPRERC2796246 - ESTCOURT TO KHWEZI FROM APPROVED TAXI RANK IN ESTCOURT WITH PASSENGERS TURN RIGHT INTO ALEXANDRA STREET CROSSING ROBOTS TURN RIGHT PATERSON STREET, LEFT INTO ALBERT STREET DROP/PICK ALONG LEFT LORNE STREET CROSSING THE BRIDGE DROP/PICK PROCEED, TURN LEFT KEMPS ROAD, PROCEED STRAIGHT THEN RIGHT UNNAMED ROAD TO KHWEZI DROPPING OFF PASSENGERS AND PICKING UP PASSENGERS ALONG ROAD IN

REVERSE ROUTES TO ESTCOURT TAXI RANK.

ALTERNATIVE BACKWARD ROUTE:

FROM KHWEZI UNNMAED ROADS WITH PASSENGERS INTO LEFT KEMPS ROAD, TURN RIGHT R103 CROSSING THE BRIDGE BECOMES LORNE STREET

STRAIGHT TILL HARDING STREET LEFT ALBERT STREET RIGHT PHILIP STREET THEN RIGHT INTO APPROVED TAXI RANK IN ESTCOURT

DROPPING RICHING BASSENGERS



LGKZNG43-2023-JAN

**REGION: ALL** 

**Application Number:** APP0149175

Applicant: NF NDLOVU 3)

ID NO. 6501105524087 Association: ENGONYAMENI TAXI OWNERS ASSOCIATION

5)

Type of application: NEW OPERATING LICENCE 7)

Vehicle Type: MINIBUS 9) Region: NINGIZMU 1 11)

12.1

**Existing Licence Holder:** NOT APPLICABLE **ID NO.** NOT APPLICABLE

2) Gazette Number: LGKZNG43-2023-JAN **Applicant Address:** 4)

1274 KWAMAKHUTHA AMANZIMTOTI

Existing Licence Holder Address: NOT APPLICABLE 6)

Operating Licence Number: LGKZN1103000634 8)

1 X 14 (SEATED) + 0 (STANDING) 10)

21004R2209WC00049709 - ENGONYAMENI TO ISIPINGO
FROM AN APPROVED RANK ON ROAD P725, INTO AND ALONG D1031, LEFT INTO D1017, LEFT INTO D1011, INTO INWABE ROAD (PICK UP AND DROP
ALONG THE WAY), LEFT INTO P725 INTO MANGOSUTHU HIGHWAY, RIGHT INTO PRINCE MCAIZENI DRIVE, RIGHT INTO DLD MAIN ROAD, RIGHT INTO
ALEXANDER AVENUE, INTO ALEXANDER AVENUE TAXI RANK, ISIPINGO AND RETURN INTO AND ALONG ALEXANDER AVENUE. INTO THE AVENUE TAXI RANK, ISIPINGO AND RETURN INTO AND ALONG THE REMAINDER OF THE FORWARD ROUTE IN
DEVENUE. REVERSE.



LGKZNG43-2023-JAN

**REGION: ALL** 

Gazette Number: LGKZNG43-2023-JAN

**Existing Licence Holder Address:** 

1 X 15 (SEATED) + 0 (STANDING)

**Operating Licence Number: NOTAVAILABLE** 

Applicant Address:

NOT APPLICABLE

.. O BOX 793

**ESTCOURT** 

Application Number: APP0149176 1)

3) Applicant: TB HADEBE ID NO. 5507015434086

Association: ESTCOURT DISTRICT TAXI ASSOCIATION

Existing Licence Holder: NOT APPLICABLE 5) **ID NO.** NOT APPLICABLE

Type of application: NEW OPERATING LICENCE 7)

Vehicle Type: MINIBUS 9) Region: UTHUKELA

11)

12.1 2202EK2202EN00050211 - WEMBEZI TO ESCOURT

> FROM APPROVED TAXI RANK IN WEMBEZI TO APPROVED TAXI RANK IN ESCOURT AND WEMBEZI RANK, INTO LONGHOMES, MAHHASHINI, KHWEZI, V. Q. DEPO, FIVE ROOM, NKWEZELA, TURN LEFT TO LOCKSLOY, NEWLANDS, LOADING AND OFFLOADING AND TURN INTO C SECTION LOADING AND OFFLOADING TURN RIGHT INTO P29 NTABAMHLOPHE ROAD INTO MARTIN ROAD, HELLET ROAD, CONNOR STREET AND TURN LEFT INTO ALEXANDRA STREET INTO TAXI RANK, OFFLOADING AND LOADING AND RETURN ALONG THE FORWARD ROUTE IN REVERSE.

2)

4)

6)

8)

10)

ALTERNATIVE ROUTE

FROM P29 NTABAMHLOPHE ROAD, INTO HARRY MILLER ROAD, SUBWAY ROAD, ALBERT STREET, PHILLIP STREET, AND TURN RIGHT INTO ALEXANDRA STREET INTO TAXI RANK. OFFLOADING, LOADING AND RETURN THE FORWARD ROUTE IN REVERSE.

SETTING DOWN AND PICKING UP PASSENGERS:

1. BACON FACTORY ROAD R103 INTO CONNOR STREET INTO ALEXANDRA STREET INTO TAXI RANK.

- 2. NARROWTEX INTO LOSKOP ROAD.
  3. MASONITE INTO BROOMCLIFFE ROAD.
  4. MASONITE INTO BANK ROAD.

- 5. MOSAIC INTO BANK ROAD.

2202EN2202DR10050199 - HLATHIKHULU TO MOOI RIVER 12.2

> FROM HLATHIKHULU TAXI RANK, INTO P169, PROCEED TO P1-7, INTO K. P. X. 0088 MOOI RIVER TAXI RANK AND RETURN ALONG THE FORWARD ROUTE IN REVERSE.

12.3 2202EN2202EN00050177 - CHARTER: FROM ESTCOURT TAXI RANK TO POINT WITHIN THE PROVINCE KZN ONLY. NO PICKING OR SETTING DOWN OF PASSENGERS EN ROUTE.

12.4

2202EN2202EN00050181 - CORNFIELDS TO ESCOURT FROM APPROVED TAXI RANK IN CORNFIELDS ALONG D489 LEFT INTO R74, LEFT INTO R103, INTO LORNE STREET, INTO HARDING STREET, INTO ALEXANDRA STREET TO APPROVED TAXI RANK IN ALEXANDRA STREET AND RETURN ALONG THE FORWARD ROUTE IN REVERSE (SUBJECT TO RESTRICTION NUMBER 5, PICKING UP AND SETTING DOWN ENROUTE).

ALTERNATIVE ROUTE

FROM APPROVED TAXI RANK IN FRERE, TURN RIGHT INTO R103, INTO LORNE STREET, INTO HARDING STREET, TURN INTO ALEXANDRA STREET INTO APPROVED TAXI RANK IN ALEXANDRA STREET AND RETURN ALONG FORWARD ROUTE IN REVERSE.
SETTING DOWN AND PICKING UP PASSENGERS.

- 1. BACON FACTORY ROAD R103 INTO CONNOR STREET INTO ALEXANDRA STREET INTO TAXI RANK. 2. NARROWTEX INTO LOSKOP ROAD.
- 3. MASONITE INTO BROOMCLIFFE ROAD.
- MASONITE INTO BANK ROAD. 5. MOSAIC INTO BANK ROAD.

12.5

2202EN202EN20050182 - DUTCH GOODHOME - ESTCOURT
FROM APPROVED TAXI RANK IN D1246, DUTCH GOODHOME TURN RIGHT TO P29 LOADING TOWARDS ESCOURT PASS UMTSHEZI HIGH SCHOOL,
PROCEED ALONG P29 OFFLOADING, PASS SHAYAMOYA, NEWLANDS, LOCKSLOY, WEMBEZI TOWNSHIP ALONG P29 INTO MARTIN ROAD, HELLET
ROAD, RICHMOND ROAD, CONNOR STREET, TURN LEFT TO ALEXANDRA STREET INTO TAXI RANK OFFLOAD AND LOAD AND RETURN ALONG FORWARD ROUTE IN REVERSE.

FROM P29 INTO HARRY MILLER ROAD, ALBERT STREET, INTO PHILLIP STREET AND ALONG ALEXANDRA STREET, INTO TAXI RANK.

2202EN2202EN00050183 - ESTCOURT TO MABHALONINI 12.6

FROM APPROVED TAXI RANK IN MABHALONINI, INTO AND ALONG R103, INTO DRUMMOND ROAD, LEFT INTO ALBERT STREET, RIGHT INTO PHILLIP STREET, INTO ALEXANDRA STREET, INTO ALEXANDRA STREET TAXI RANK AND RETURN ALONG THE FORWARD ROUTE IN REVERSE.

2202EN2202EN00050184 - ESIGODLWENI TO ESTCOURT 12.7

FROM APPROVED TAXI RANK IN ESIGODLWENI, INTO R17, INTO AND ALONG R103, INTO LORNE STREET, INTO HARDING STREET, INTO ALEXANDRA STREET, INTO ALEXANDRA TAXI RANK AND RETURN ALONG FORWARD ROUTE IN REVERSE.



LGKZNG43-2023-JAN

**REGION: ALL** 

#### 12.8 2202EN2202EN00050198 - HLATHIKHULU TO ESCOURT

FROM APPROVED TAXI RANK IN HLATHIKHULU INTO C1326, INTO P391, ALONG D1240, PROCEED ALONG P28-9 VIA NHLALAKAHLE NTABAMHLOPHE POLICE STATION, TURN TO P29 LOADING ALONG THE ROUTE UP DUTCH GOODHOME, OFFLOADING ONLY ALONG P29 INTO MARTIN ROAD, HELLET ROAD, RICHMOND ROAD, CONNOR STREET, TURN LET INTO ALEXANDRA STREET INTO TAXI RANK ESCOURT AND RETURN ALONG FORWARD ROUTE IN REVERSE.

SROM APPROVED TAXI RANK IN HLATHIKHULU P170, INTO R103, INTO DRUMMOND ROAD, INTO ALBERT STREET INTO HARDING STREET, INTO ALEXANDRA STREET RANK ESCOURT, DIRECT AND RETURN

ONION TROM APPROVED TAXI RANK IN HLATHIKHULU P171 INTO R103, INTO P29, HARRY MILLER ROAD, SUBWAY ROAD, ALBERT STREET, PHILLIP STREET, ALONG ALEXANDRA STREET INTO TAXI RANK ESCOURT AND RETURN.

FROM APPROVED TAXI RANK IN HLATHIKHULU INTO P28 JOIN P379, PASSING KWADLAMINI, KWANDABA, JOIN P29, PROCEED TO HARRY MILLER ROAD, SUBWAY ROAD, INTO ALBERT STREET, PHILLIP STREET, ALEXANDRA STREET, INTO TAXI RANK ESCOURT. OFFLOADING, LOADING AND RETURN.

### SETTING DOWN AND PICKING UP PASSENGERS:

- 1. BACON FACTORY ROAD R103 INTO CONNOR STREET INTO ALEXANDRA STREET INTO TAXI RANK.
- 2. NARROWTEX INTO LOSKOP ROAD; 3. MASONITE INTO BROOMCLIFFE ROAD; 4. MASONITE INTO BANK ROAD; AND
- MOSAIC INTO BANK ROAD.

#### 2202EN2202EN00050201 - ESCOURT HOSTEL TO ESCOURT 12.9

FROM ESCOURT TAXI RANK INTO ALEXANDRA STREET, RIGHT INTO HARDING STREET, LEFT INTO ALBERT STREET, INTO EXTENSION ROAD, INTO DRUMMOND ROAD, LEFT INTO LORNE STREET, INTO R103, LEFT INTO KEMPS ROAD AND PROCEED TO THE HOSTEL TAXI RANK AND RETURN ALONG THE FORWARD ROUTE IN REVERSE

### 12.10

2202EN2202EN00050203 - ESTCOURT TO KWA-DLAMINI FROM APPROVED TAXI RANK IN KWA-DLAMINI INTO P379 LOADING AND OFFLOADING INTO EMTSHEZI HIGH SCHOOL AND TURN RIGHT INTO P29 NTABAMHLOPHE ROAD, OFFLOADING ONLY, PASS SHAYAMOYA, NEWLANDS, LOCKSLOY AND WEMBEZI, INTO MARTIN ROAD, HELLET ROAD, RICHMOND ROAD, CONNOR STREET, TURN LEFT INTO ALEXANDRA STREET INTO TAXI RANK AND RETURN THE FORWARD ROUTE IN REVERSE.

FROM P29 INTO HARRY MILLER ROAD, SUBWAY ROAD, ALBERT STREET, PHILLIP STREET, ALONG ALEXANDRA STREET INTO TAXI RANK OFFLOADING, LOADING AND RETURN.

FROM P29 INTO HARRY MILLER ROAD, SUBWAY ROAD, ALBERT STREET, PHILLIP STREET, ALONG ALEXANDRA STREET INTO TAXI RANK OFFLOADING, LOADING AND RETURN.

### 2202EN2202EN00050204 - MHUBHENLTO ESTCOURT 12.11

2202EN2202EN00050204 - MHUBHENI TO ESTCOURT
FROM MHUBHENI TAXI RANK INTO D1381 LOADING AND OFFLOADING ALONG THE WAY. PASS GREYSTONE, HILTON FARM, WEMBEZI OFFLOADING
AND TURN RIGHT INTO P29 NTABAMHLOPHE ROAD, OFFLOADING, INTO MARTIN ROAD, HELLET ROAD, RICHMOND ROAD, CONNOR STREET, AND
TURN LEFT INTO ALEXANDRA STREET INTO TAXI RANK AND RETURN ALONG THE FORWARD ROUTE IN REVERSE.
FROM MHUBHENI ALONG P17, DALTON, LOADING AND OFFLOADING ALONG THE WAY, PASS GREYSTONE, BLUE HAZE, INTO P29 NTABAMHLOPHE

ROAD, INTO MARTIN ROAD, HELLET ROAD, CONNOR STREET, AND TURN LEFT INTO ALEXANDRA STREET, INTO TAXI RANK, OFFLOADING, LOADING AND RETURN

FROM P29 INTO HARRY MILLER ROAD, RIGHT INTO SUBWAY ROAD, RIGHT INTO ALBERT STREET, LEFT INTO PHILLIP STREET, INTO ALEXANDRA STREET, INTO THE TAXI RANK AND RETURN.

FROM P29. INTO HARY MILLER ROAD, INTO SUBWAY ROAD,INTO ALBERT STREET INTO PHILLIPS STREET INTO ALEXANDRA STREET INTO TAXI RANK AND RETURN

### 12.12 2202EN2202EN00050205 - MDWEBU TO ESCOURT

FROM APPROVED TAXI RANK IN NDWEBU INTO AND ALONG D1382, LEFT INTO P29, PASS EMTSHEZI HIGH SCHOOL, SHAYAMOYA, NEWLANDS, LOCHSLOY, WEMBEZI, INTO MARTIN ROAD, HELLET ROAD, RICHMOND ROAD, CONNOR STREET, LEFT INTO ALEXANDRA STREET, INTO TAXI RANK AND RETURN ALONG THE FORWARD IN REVERSE

### 12.13 2202EN2202EN00050206 - PHAPHAKHULU TO ESCOURT

FROM APPROVED TAXI RANK IN PHAPHAKHULU INTO SAGITTARIUS AVENUE. PHAPHAKHULUINTO R74. WEENEN ROAD AND LEET TO ESIGODI WENI LOADING AND OFFLOADING AND TURN RIGHT INTO R74, INTO R103, INTO LORNE STREET, INTO HARDING STREET AND TURN RIGHT INTO ALEXANDRA STREET INTO THE TAXI RANK, OFFLOADING, LOADING AND RETURN ALONG THE FORWARD ROUTE IN REVERSE.

### 12.14 2202EN2202EN00050207 - SHAYAMOYA TO ESCOURT

FROM APPROVED TAXI RANK IN KWA-XABA STORE, INTO BOSHI, INTO SHAYAMOYA A, INTO SHAYAMOYA B, RIGHT INTO P29, NTABAMHLOPHE ROAD, LOADING AND OFFLOADING, PASS SHAYAMOYA, NEWLANDS, LOCHSLOY, WEMBEZI, OFFLOADING ONLY, INTO MELLET ROAD, RICHMOND ROAD, CONNOR STREET, INTO ALEXANDRA STREET INTO THE TAXI RANK. OFFLOADING, LOADING AND RETURN ALONG THE FORWARD ROUTE IN REVERSE.

## ALTERNATIVE ROUTE

FROM P29 INTO HARRY MILLER ROAD, SUBWAY ROAD, ALBERT STREET, ALONG ALEXANDRA STREET INTO THE TAXI RANK AND RETURN ALONG THE FORWARD ROUTE IN REVERSE.

### SETTING DOWN AND PICKING UP PASSENGERS:

1.BACON FACTORY ROAD R103 INTO CONNOR STREET INTO ALEXANDRA

STREET INTO TAXI RANK.

2.NARROWTEX INTO LOSKOP ROAD.

3.MASONITE INTO BROOMCLIFFE ROAD.

4 MASONITE INTO BANK BOAD

5.MOSAIC INTO BANK ROAD



LGKZNG43-2023-JAN

**REGION: ALL** 

12.15

2202EN2202EN00050208 - ESTCOURT TO ESTCOURT
FROM APPROVED TAXI RANK IN MVUNDLWENI KWANDABA, MHLUNGWINI SCHOOL, A 1416, LOADING AND OFFLOADING INTO EMTSHEZI HIGH
SCHOOL, INTO P29, NTABAMHLOPHE ROAD, OFFLOADING ONLY PASS SHAYAMOYA, NEWLANDS, LOCKSLOY, WEMBEZ INTO A MARTIN ROAD, HELLET ROAD, RICHMOND ROAD, CONNOR STREET AND TURN LEFT INTO ALEXANDRA STREET INTO THE TAXI RANK, OFFLOADING AND LOADING AND RETURN ALONG THE FORWARD ROUTE IN REVERSE.

ROM P29 INTO HARRY MILLER ROAD, SUBWAY ROAD, ALBERT STREET ALONG ALEXANDRA STREET, INTO THE TAXI RANK, OFFLOADING, LOADING AND RETURN.

2202EN2202EN00050210 - SOBABILI TO ESCOURT

FROM APPROVED TAXI RANK IN SOBABILI, INTO AND ALONG D1241, LEFT INTO P29 NTABAMHLOPHE ROAD LOADING AND OFFLOADING. PASS EMTSHEZI HIGH SCHOOL, SHAYAMOYA, NEWLANDS, LOCHSLOY, WEMBEZI INTO MARTIN ROAD, HELLET ROAD, RICHMOND ROAD, CONNOR STREET, TURN LEFT INTO ALEXANDRA STREET INTO THE TAXI RANK AND RETURN ALONG THE FORWARD ROUTE IN REVERSE.

ALTRERANTIVE ROUTE

FROM P29 INTO HARRY MILLER ROAD, SUBWAY ROAD, ALBERT STREET, PHILLIP STREET ALONG ALEXANDRA STREET INTO THE TAXI RANK AND RETURN

SETTING DOWN AND PICKING UP PASSENGERS:

1.BACON FACTORY ROAD R103 INTO CONNOR STREET INTO ALEXANDRA

STREET INTO TAXI RANK.

2.NARROWTEX INTO LOSKOP ROAD.

3.MASONITE INTO BROOMCLIFFE ROAD.

4.MASONITE INTO BANK ROAD 5.MOSAIC INTO BANK ROAD.

12.17

2202EN2203BL10050215 - ESTCOURT TO ZWELISHA:
FROM APPROVED TAXI RANK IN ZWELITSHA LOCATION AND TURN LEFT INTO P29 NTABAMHLOPHE ROAD LOADING AND OFFLOADING ALONG THE
WAY. UP TO WEMBEZI, PROCEED ALONG P29, INTO MARTIN ROAD, HELLET ROAD, RICHMOND ROAD, CONNOR STREET ,TURN INTO ALEXANDRA STREET INTO TAXI RANK AND RETURN ALONG THE FORWARD ROUTE IN REVERSE.

12.18

KZPRERC2796246 - ESTCOURT TO KHWEZI
FROM APPROVED TAXI RANK IN ESTCOURT WITH PASSENGERS TURN RIGHT INTO ALEXANDRA STREET CROSSING ROBOTS TURN RIGHT PATERSON
STREET, LEFT INTO ALBERT STREET DROP/PICK ALONG LEFT LORNE STREET CROSSING THE BRIDGE DROP/PICK PROCEED, TURN LEFT KEMPS
ROAD, PROCEED STRAIGHT THEN RIGHT UNNAMED ROAD TO KHWEZI DROPPING OFF PASSENGERS AND PICKING UP PASSENGERS ALONG ROAD IN
REVERSE ROUTES TO ESTCOURT TAXI RANK.
ALTERNATIVE BACKWARD ROUTE:
FROM KHWEZI UNNMAED ROADS WITH PASSENGERS INTO LEFT KEMPS ROAD, TURN RIGHT R103 CROSSING THE BRIDGE BECOMES LORNE STREET
STRAIGHT TILL HARDING STREET LEFT ALBERT STREET RIGHT PHILIP STREET THEN RIGHT INTO APPROVED TAXI RANK IN ESTCOURT
DROPPING/PICKING PASSENGERS.



LGKZNG43-2023-JAN

**REGION: ALL** 

1) Application Number: APP0149177

3) Applicant: Z CHAMANE ID NO. 7402281038084

Association: M.N.R (UMLAZI WEST) TAXI ASSOCIATION

5) Existing Licence Holder: NOT APPLICABLE

**ID NO.** NOT APPLICABLE

7) Type of application: NEW OPERATING LICENCE

9) Vehicle Type: MINIBUS TAXI

11) Region: NINGIZMU 2

2) Gazette Number: LGKZNG43-2023-JAN

4) Applicant Address:

LOT 11024 HAMMONDS FARM WATERLOO VERULUM 4340

6) Existing Licence Holder Address:

NOT APPLICABLE

8) Operating Licence Number: LGKZN1203000890

10) 1 X 9-16 (SEATED) + 0 (STANDING)

12.1 220BG92206LS00192412 - CORNER OF NGQWELE ROAD AND UKHOZI ROAD UMLAZI STATION? DURBAN (ALTERNATIVE).

FROM THE CORNER OF NGWELE ROAD AND UKHOZI ROAD (UMLAZI STATION) ALONG NGQWELE ROAD LEFT INTO MANGOSUTHU HIGHWAY RIGHTR INTO ROAD 1403, INTO ROAD 1203, RIGHT INTO ROAD NO 1204 AND PROCEED TO EZINDONGENI OFF LOAD AND LOAD LEFT INTO MANGOSUTHU HIGHWAY INTO M4 INTO WEST STREET RIGHT INTO TO POINT ROAD, RIGHT INTO BAY TERRACE, RIGHT INTO SHEPTONE STREET, LEFT INTO PINE STREET TO PINE STREET OR UNIVERSITY AVENUE TAXI RANK, LOAD AND RETURN IN REVERSE.

12.2 220BG92202JH00192415 - CORNER OF NQWELE ROAD AND UKHOZI ROAD UMLAZI STATION - CLAIRWOOD.

FROM THE CORNER OF NGWELE ROAD AND UKHOZI ROAD (UMLAZI STATION) ALONG NGQWELE ROAD INTO ROAD 1103, RIGHT INTO SIMELANE ROAD INTO MUGARE ROAD, RIGHT INTO SOLITH SPINAL ROAD PROCEED TO LIMI 47LCC

RETURN ALONG SOUTH SPINAL ROAD, LEFT INTO MUGABE ROAD INTO SIMELANE ROAD, RIGHT INTO ROAD NO 1103, LEFT INTO ROAD NO 1103, LEFT INTO ROAD 1204 AND PROCEED TO EZINDONGENI OFF LOAD AND LOAD. INTO MANGOSUTHU HIGHWAY, LEFT INTO OLD SOUTH COAST ROAD, LEFT INTO PENDLEBURY ROAD, RIGHT INTO LEICHESTER ROAD, LEFT INTO KENYON HOWDEN ROAD, RIGHT IONTO MONCLAIR ROAD, RIGHT INTO WOOD ROAD, INTO ROLAND CHAMPAN DRIVE, RETURN IN REVERSE.

12.3 220BG9220BGC00192418 - CORNER OF NGQWELE ROAD AND UKHOZI ROAD UMLAZI STATION - BLUFF.

FROM THE CORNER OF NGWELE ROAD AND UKHOZI ROAD (UMLAZI STATION) ALONG NGQWELE ROAD LEFT INTO MANGOSUTHU HIGHWAY, LEFT INTO ROAD NO 403 RIGHT INTO VENI YENI ROAD, RIGHT INTO SOLOMON MAHLANGU ROAD, LEFT INTO MANGOSUTHU HIGHWAY, MANGOSUTHU HIGHWAY M4(SOUTHERN FREEWAY), HIMALAYS OFF RAMP INTO SERVICES ROAD RIGHT INTO DURANTA ROAD, LEFT INTO TARA ROAD, INTO GRAY'S INN ROAD AND PROCEED RIGHT INTO TARA ROAD INTO WESLEY ROAD, LEFT INTO LIGHT HOUSE ROAD, LEFT INTO BLUFF ROAD (M16), AND PROCEED TO SOUTH COAST ROAD RIGHT INTO MANGOSUTHU HIGHWAY AND PROCEED TO THE STARING POINT AS PER FORWARD ROUTE IN REVERSE.CONDITION: NO PICKING UP OF PASSENGERS ALONG THE ROUTE OTHER THEN THOSE DESTINED FOR UMLAZI.

12.4 220BG92202JB00192419 - CORNER OF NQWELE ROAD AND UKHOZI ROAD UMLAZI STATION – JACOBS

FROM THE CORNER OF NGWELE ROAD AND UKHOZI ROAD (UMLAZI STATION) ALONG NGQWELE ROAD LEFT INTO ROAD NO 804, INTO ZIHLAHLA ROAD, RIGHT INTO UKHOZI ROAD, LEFT INTO MANGOSUTHU HIGHWAY AND PROCEED TO CORNER OF ROAD NO 1202 AND MANGOSUTHU HIGHWAY (EZINDONGENI) OFFLOAD AND LOAD, INTO MANGOSUTHU HIGHWAY, M4(SOUTHERN FREEWAY), HIMALAYAS ROAD OFF RAMP, RIGHT INTO DURANTA ROAD, LEFT INTO LANSDOWNE ROAD, RIGHT INTO LERWICK ROAD, LEFT INTO CHAMBERLAIN ROAD, LEFT INTO BLUFF ROAD, LEFT INTO SOUTH

COAST ROAD AND RETURN ALONG THE SAME ROUTE.

11.B. JACOBS VIA WEMA: MANGOSUTHU HIGHWAY, SOUTH COASTS ROAD, RIGHT INTO HIMALAYAS ROAD AND CONTINUE AS PER ROUTE (A) ABOVE.

12.5 220BG92206RK00192420 - CORNER OF NQWELE ROAD AND UKHOZI ROAD UMLAZI STATION - PINETOWN

FROM THE CORNER OF NGWELE ROAD AND UKHOZI ROAD (UMLAZI STATION) ALONG UKHOZI ROAD, LEFT INTO MAGOSUTHU HIGHWAY AND PROCEED TO CORNER OF ROAD 1202 AND MANGOSUTHU HIGHWAY(EZINDONGENI) OFF LOAD AND LOAD, MANGOSUTHU HIGHWAY, N2 FREEWAY, N3 (WESTERN FREEWAY), M13, LEFT INTO EDEN ROAD OFF RAMP, RIGHT INTO STAPLETON ROAD, LEFT INTO OLD MAIN ROAD, RIGHT INTO ESCOM ROAD, LEFT INTO SHEPSTONE ROAD, RIGHT INTO CROMPTON ROAD, RIGHT INTO HILL STREET AND PROCEED TO TAXI RANK AND RETURN ALONG THE SAME ROUTE IN REVERSE.

12.6 220BG9220BG500192407 - CORNER OF NGQWELE ROAD AND UKHOZI ROAD UMLAZI STATION - EMAWELENI.

FROM CORNER OF NGQWELE ROAD AND UKHOZI ROAD (UMLAZI STATION) ALONG NGQWELE ROAD LEFT INTO ROAD 804 INTO ZIHLAHLA ROAD RIGHT INTO UKHOZI ROAD LEFT INTO MANGOSUTHU HIGHWAY AND PROCEED TO CORNER OF ROAD 1202 AND MANGOSUTHU HIGHWAY (EZINDONGENI) OFF LOAD AND LOAD TURN LEFT INTO ROAD NO 2003 AND PROCEED TO EMAWELENI AND RETURN TO UMLAZI STATION ALONG OF THE ROUTES RELOW

12.7 220BG9220BG600192409 - CORNER OF NGQWELE ROAD AND UKHOZI ROAD UMLAZI STATION - EZIMBUZINI

FROM THE CORNER OF NGWELE ROAD AND UKHOZI ROAD (UMLAZI STATION) ALONG NGQWELE ROAD RIGHT INTO MANGOSUTHU HIGHWAY LEFT INTO JOSAIH DIAMINI ROAD, INTO ROAD NO 1102 LEFT INTO ROAD NO 1103 RIGHT INTO MANGOSUTHU HIGHWAY AND PROCEED TO EZINDONGENI OFF LOAD AND LOAD TURN RIGHT INTO VENI YENI ROAD INTO ROAD NO 12 INTO OLD SOUTH COAST ROAD TO REUNION STATION TO DROP OFF PASSENGERS AND RETURN ALONG OLD SOUTH COAST ROAD INTO ROAD NO 12 AND PROCEED TO EZIMBUZINI TAXI RANK.

12.8 220BG921004R00192410 - CORNER OF NQWELE ROAD AND UKHOZI ROAD UMLAZI STATION - DURBAN (PINE STREET TAXI RANK).

FROM THE CORNER OF NGWELE ROAD AND UKHOZI ROAD (UMLAZI STATION) ALONG UKHOZI ROAD RIGHT INTO MANGOSUTHU HIGHWAY LEFT INTO JOSIAH DLAMINI ROAD RIGHT INTO MPEVU ROAD LEFT INTO ROAD NO 108075 AND RETURN LEFT TO MPEVU ROAD LEFT INTO SOQALABA AVENUE INTO SIQANDU ROAD AND RETURN ALONG SINQANDU INTO SOQALABA AVENUE RIGHT INTO MPEVU ROAD RIGHT INTO ROAD NO 1002 LEFT INTO ROAD 1103 RIGHT INTO MANGOSUTHU HIGHWAY AND PROCEED TO EZINDONDENI OFF LOAD AND LOAD TURN INTO THE M4 RIGHT INTO WEST STREET. FIELD STREET TO PINE TAXI RANK.

1)



## GAZETTE

LGKZNG43-2023-JAN

**REGION: ALL** 

Application Number: APP0149180 Applicant: PM HADEBE 3) ID NO. 5610160748084 Association: ESTCOURT DISTRICT TAXI ASSOCIATION **Existing Licence Holder:** NOT APPLICABLE **ID NO.** NOT APPLICABLE 5)

Gazette Number: LGKZNG43-2023-JAN 2) 4) Applicant Address:

**ESTCOURT** 

**Existing Licence Holder Address:** 6) NOT APPLICABLE

Type of application: NEW OPERATING LICENCE 7)

Vehicle Type: MINIBUS 9)

**Operating Licence Number: NOTAVAILABLE** 

1 X 15 (SEATED) + 0 (STANDING) 10)

Region: UTHUKELA 11)

12.1 2202EK2202EN00050211 - WEMBEZI TO ESCOURT

> FROM APPROVED TAXI RANK IN WEMBEZI TO APPROVED TAXI RANK IN ESCOURT AND WEMBEZI RANK, INTO LONGHOMES, MAHHASHINI, KHWEZI, V. Q. DEPO, FIVE ROOM, NKWEZELA, TURN LEFT TO LOCKSLOY, NEWLANDS, LOADING AND OFFLOADING AND TURN INTO C SECTION LOADING AND OFFLOADING TURN RIGHT INTO P29 NTABAMHLOPHE ROAD INTO MARTIN ROAD, HELLET ROAD, CONNOR STREET AND TURN LEFT INTO ALEXANDRA STREET INTO TAXI RANK, OFFLOADING AND LOADING AND RETURN ALONG THE FORWARD ROUTE IN REVERSE.

8)

ALTERNATIVE ROUTE

FROM P29 NTABAMHLOPHE ROAD, INTO HARRY MILLER ROAD, SUBWAY ROAD, ALBERT STREET, PHILLIP STREET, AND TURN RIGHT INTO ALEXANDRA STREET INTO TAXI RANK. OFFLOADING, LOADING AND RETURN THE FORWARD ROUTE IN REVERSE.

SETTING DOWN AND PICKING UP PASSENGERS:

1. BACON FACTORY ROAD R103 INTO CONNOR STREET INTO ALEXANDRA STREET INTO TAXI RANK.

NARROWTEX INTO LOSKOP ROAD. MASONITE INTO BROOMCLIFFE ROAD. MASONITE INTO BANK ROAD.

MOSAIC INTO BANK ROAD

12.2 2202EN2202DR10050199 - HLATHIKHULU TO MOOI RIVER

> FROM HLATHIKHULU TAXI RANK, INTO P169, PROCEED TO P1-7, INTO K. P. X. 0088 MOOI RIVER TAXI RANK AND RETURN ALONG THE FORWARD ROUTE IN REVERSE

12.3 2202EN2202EN00050177 - CHARTER: FROM ESTCOURT TAXI RANK TO POINT WITHIN THE PROVINCE KZN ONLY. NO PICKING OR SETTING DOWN OF

2202EN2202EN00050181 - CORNFIELDS TO ESCOURT 12.4

FROM APPROVED TAXI RANK IN CORNFIELDS ALONG D489 LEFT INTO R74, LEFT INTO R103, INTO LORNE STREET, INTO HARDING STREET, INTO ALEXANDRA STREET TO APPROVED TAXI RANK IN ALEXANDRA STREET AND RETURN ALONG THE FORWARD ROUTE IN REVERSE (SUBJECT TO RESTRICTION NUMBER 5, PICKING UP AND SETTING DOWN ENROUTE).

FROM APPROVED TAXI RANK IN FRERE, TURN RIGHT INTO R103, INTO LORNE STREET, INTO HARDING STREET, TURN INTO ALEXANDRA STREET INTO PROM APPROVED TAXI HANK IN FRERE, TURN RIGHT INTO HIGS, INTO LORNE STREET, INTO HARDINI
APPROVED TAXI RANK IN ALEXANDRA STREET AND RETURN ALONG FORWARD ROUTE IN REVERSE.
SETTING DOWN AND PICKING UP PASSENGERS.

1. BACON FACTORY ROAD R103 INTO CONNOR STREET INTO ALEXANDRA STREET INTO TAXI RANK.

2. NARROWTEX INTO LOSKOP ROAD.

3. MASONITE INTO BROOMCLIFFE ROAD.

4. MASONITE INTO BANK ROAD.

5. MOSAIC INTO BANK ROAD.

12.5

2202EN2202EN00050182 - DUTCH GOODHOME - ESTCOURT FROM APPROVED TAXI RANK IN D1246. DUTCH GOODHOME TURN RIGHT TO P29 LOADING TOWARDS ESCOURT PASS UMTSHEZI HIGH SCHOOL. PROCEED ALONG P29 OFFLOADING, PASS SHAYAMOYA, NEWLANDS, LOCKSLOY, WEMBEZI TOWNSHIP ALONG P29 INTO MARTIN ROAD, HELLET ROAD, RICHMOND ROAD, CONNOR STREET, TURN LEFT TO ALEXANDRA STREET INTO TAXI RANK OFFLOAD AND LOAD AND RETURN ALONG FORWARD ROUTE IN REVERSE.

ALTERNATIVE ROUTE

FROM P29 INTO HARRY MILLER ROAD, ALBERT STREET, INTO PHILLIP STREET AND ALONG ALEXANDRA STREET, INTO TAXI RANK

12.6

2202EN2202EN00050183 - ESTCOURT TO MABHALONINI FROM APPROVED TAXI RANK IN MABHALONINI, INTO AND ALONG R103, INTO DRUMMOND ROAD, LEFT INTO ALBERT STREET, RIGHT INTO PHILLIP STREET, INTO ALEXANDRA STREET, INTO ALEXANDRA STREET TAXI RANK AND RETURN ALONG THE FORWARD ROUTE IN REVERSE.

12.7 2202EN2202EN00050184 - ESIGODLWENI TO ESTCOURT

22/02EN/20/2EN/00/0344 - ESIGUDLWENI 10 ESTGUDHT FROM APPROVED TAXI RANK IN ESIGODLWENI, INTO R17, INTO AND ALONG R103, INTO LORNE STREET, INTO HARDING STREET, INTO ALEXANDRA STREET, INTO ALEXANDRA TAXI RANK AND RETURN ALONG FORWARD ROUTE IN REVERSE.



LGKZNG43-2023-JAN

**REGION: ALL** 

#### 12.8 2202EN2202EN00050198 - HLATHIKHULU TO ESCOURT

FROM APPROVED TAXI RANK IN HLATHIKHULU INTO C1326, INTO P391, ALONG D1240, PROCEED ALONG P28-9 VIA NHLALAKAHLE NTABAMHLOPHE POLICE STATION, TURN TO P29 LOADING ALONG THE ROUTE UP DUTCH GOODHOME, OFFLOADING ONLY ALONG P29 INTO MARTIN ROAD, HELLET ROAD, RICHMOND ROAD, CONNOR STREET, TURN LET INTO ALEXANDRA STREET INTO TAXI RANK ESCOURT AND RETURN ALONG FORWARD ROUTE IN REVERSE.

SROM APPROVED TAXI RANK IN HLATHIKHULU P170, INTO R103, INTO DRUMMOND ROAD, INTO ALBERT STREET INTO HARDING STREET, INTO ALEXANDRA STREET RANK ESCOURT, DIRECT AND RETURN

ONION TROM APPROVED TAXI RANK IN HLATHIKHULU P171 INTO R103, INTO P29, HARRY MILLER ROAD, SUBWAY ROAD, ALBERT STREET, PHILLIP STREET, ALONG ALEXANDRA STREET INTO TAXI RANK ESCOURT AND RETURN.

FROM APPROVED TAXI RANK IN HLATHIKHULU INTO P28 JOIN P379, PASSING KWADLAMINI, KWANDABA, JOIN P29, PROCEED TO HARRY MILLER ROAD, SUBWAY ROAD, INTO ALBERT STREET, PHILLIP STREET, ALEXANDRA STREET, INTO TAXI RANK ESCOURT. OFFLOADING, LOADING AND RETURN.

### SETTING DOWN AND PICKING UP PASSENGERS:

- 1. BACON FACTORY ROAD R103 INTO CONNOR STREET INTO ALEXANDRA STREET INTO TAXI RANK.
- 2. NARROWTEX INTO LOSKOP ROAD; 3. MASONITE INTO BROOMCLIFFE ROAD; 4. MASONITE INTO BANK ROAD; AND
- MOSAIC INTO BANK ROAD.

#### 2202EN2202EN00050201 - ESCOURT HOSTEL TO ESCOURT 12.9

FROM ESCOURT TAXI RANK INTO ALEXANDRA STREET, RIGHT INTO HARDING STREET, LEFT INTO ALBERT STREET, INTO EXTENSION ROAD, INTO DRUMMOND ROAD, LEFT INTO LORNE STREET, INTO R103, LEFT INTO KEMPS ROAD AND PROCEED TO THE HOSTEL TAXI RANK AND RETURN ALONG THE FORWARD ROUTE IN REVERSE

### 12.10

2202EN2202EN00050203 - ESTCOURT TO KWA-DLAMINI FROM APPROVED TAXI RANK IN KWA-DLAMINI INTO P379 LOADING AND OFFLOADING INTO EMTSHEZI HIGH SCHOOL AND TURN RIGHT INTO P29 NTABAMHLOPHE ROAD, OFFLOADING ONLY, PASS SHAYAMOYA, NEWLANDS, LOCKSLOY AND WEMBEZI, INTO MARTIN ROAD, HELLET ROAD, RICHMOND ROAD, CONNOR STREET, TURN LEFT INTO ALEXANDRA STREET INTO TAXI RANK AND RETURN THE FORWARD ROUTE IN REVERSE.

FROM P29 INTO HARRY MILLER ROAD, SUBWAY ROAD, ALBERT STREET, PHILLIP STREET, ALONG ALEXANDRA STREET INTO TAXI RANK OFFLOADING, LOADING AND RETURN.

FROM P29 INTO HARRY MILLER ROAD, SUBWAY ROAD, ALBERT STREET, PHILLIP STREET, ALONG ALEXANDRA STREET INTO TAXI RANK OFFLOADING, LOADING AND RETURN.

### 2202EN2202EN00050204 - MHUBHENLTO ESTCOURT 12.11

2202EN2202EN00050204 - MHUBHENI TO ESTCOURT FROM MHUBHENI TAXI RANK INTO D1381 LOADING AND OFFLOADING ALONG THE WAY. PASS GREYSTONE, HILTON FARM, WEMBEZI OFFLOADING AND TURN RIGHT INTO P29 NTABAMHLOPHE ROAD, OFFLOADING, INTO MARTIN ROAD, HELLET ROAD, RICHMOND ROAD, CONNOR STREET, AND TURN LEFT INTO ALEXANDRA STREET INTO TAXI RANK AND RETURN ALONG THE FORWARD ROUTE IN REVERSE. FROM MHUBHENI ALONG P17, DALTON, LOADING AND OFFLOADING ALONG THE WAY, PASS GREYSTONE, BLUE HAZE, INTO P29 NTABAMHLOPHE ROAD, INTO MARTIN ROAD, HELLET ROAD, CONNOR STREET, AND TURN LEFT INTO ALEXANDRA STREET, INTO TAXI RANK, OFFLOADING, LOADING

AND RETURN

FROM P29 INTO HARRY MILLER ROAD, RIGHT INTO SUBWAY ROAD, RIGHT INTO ALBERT STREET, LEFT INTO PHILLIP STREET, INTO ALEXANDRA STREET, INTO THE TAXI RANK AND RETURN.

ROM P29. INTO HARY MILLER ROAD, INTO SUBWAY ROAD,INTO ALBERT STREET INTO PHILLIPS STREET INTO ALEXANDRA STREET INTO TAXI RANK AND RETURN.

### 12.12 2202EN2202EN00050205 - MDWEBU TO ESCOURT

FROM APPROVED TAXI RANK IN NDWEBU INTO AND ALONG D1382, LEFT INTO P29, PASS EMTSHEZI HIGH SCHOOL, SHAYAMOYA, NEWLANDS, LOCHSLOY, WEMBEZI, INTO MARTIN ROAD, HELLET ROAD, RICHMOND ROAD, CONNOR STREET, LEFT INTO ALEXANDRA STREET, INTO TAXI RANK AND RETURN ALONG THE FORWARD IN REVERSE

### 12.13 2202EN2202EN00050206 - PHAPHAKHULU TO ESCOURT

FROM APPROVED TAXI RANK IN PHAPHAKHULU INTO SAGITTARIUS AVENUE. PHAPHAKHULUINTO R74. WEENEN ROAD AND LEET TO ESIGODI WENI LOADING AND OFFLOADING AND TURN RIGHT INTO R74, INTO R103, INTO LORNE STREET, INTO HARDING STREET AND TURN RIGHT INTO ALEXANDRA STREET INTO THE TAXI RANK, OFFLOADING, LOADING AND RETURN ALONG THE FORWARD ROUTE IN REVERSE.

### 12.14 2202EN2202EN00050207 - SHAYAMOYA TO ESCOURT

FROM APPROVED TAXI RANK IN KWA-XABA STORE, INTO BOSHI, INTO SHAYAMOYA A, INTO SHAYAMOYA B, RIGHT INTO P29, NTABAMHLOPHE ROAD, LOADING AND OFFLOADING, PASS SHAYAMOYA, NEWLANDS, LOCHSLOY, WEMBEZI, OFFLOADING ONLY, INTO MELLET ROAD, RICHMOND ROAD, CONNOR STREET, INTO ALEXANDRA STREET INTO THE TAXI RANK. OFFLOADING, LOADING AND RETURN ALONG THE FORWARD ROUTE IN REVERSE.

## ALTERNATIVE ROUTE

FROM P29 INTO HARRY MILLER ROAD, SUBWAY ROAD, ALBERT STREET, ALONG ALEXANDRA STREET INTO THE TAXI RANK AND RETURN ALONG THE FORWARD ROUTE IN REVERSE.

### SETTING DOWN AND PICKING UP PASSENGERS:

1.BACON FACTORY ROAD R103 INTO CONNOR STREET INTO ALEXANDRA

STREET INTO TAXI RANK.

2.NARROWTEX INTO LOSKOP ROAD.

3.MASONITE INTO BROOMCLIFFE ROAD.

4 MASONITE INTO BANK BOAD 5.MOSAIC INTO BANK ROAD



LGKZNG43-2023-JAN

**REGION: ALL** 

12.15

2202EN2202EN00050208 - ESTCOURT TO ESTCOURT FROM APPROVED TAXI RANK IN MYUNDLWENI KWANDABA, MHLUNGWINI SCHOOL, A 1416, LOADING AND OFFLOADING INTO EMTSHEZI HIGH SCHOOL, INTO P29, NTABAMHLOPHE ROAD, OFFLOADING ONLY PASS SHAYAMOYA, NEWLANDS, LOCKSLOY, WEMBEZI INTO A MARTIN ROAD HELLET ROAD, RICHMOND ROAD, CONNOR STREET AND TURN LEFT INTO ALEXANDRA STREET INTO THE TAXI RANK, OFFLOADING AND LOADING AND RETURN ALONG THE FORWARD ROUTE IN REVERSE.

ROM P29 INTO HARRY MILLER ROAD, SUBWAY ROAD, ALBERT STREET ALONG ALEXANDRA STREET, INTO THE TAXI RANK, OFFLOADING, LOADING AND RETURN

2202EN2202EN00050210 - SOBABILI TO ESCOURT

FROM APPROVED TAXI RANK IN SOBABILI, INTO AND ALONG D1241, LEFT INTO P29 NTABAMHLOPHE ROAD LOADING AND OFFLOADING. PASS EMTSHEZI HIGH SCHOOL, SHAYAMOYA, NEWLANDS, LOCHSLOY, WEMBEZI INTO MARTIN ROAD, HELLET ROAD, RICHMOND ROAD, CONNOR STREET, TURN LEFT INTO ALEXANDRA STREET INTO THE TAXI RANK AND RETURN ALONG THE FORWARD ROUTE IN REVERSE

ALTRERANTIVE ROUTE

FROM P29 INTO HARRY MILLER ROAD, SUBWAY ROAD, ALBERT STREET, PHILLIP STREET ALONG ALEXANDRA STREET INTO THE TAXI RANK AND RETURN

SETTING DOWN AND PICKING UP PASSENGERS:

1.BACON FACTORY ROAD R103 INTO CONNOR STREET INTO ALEXANDRA

STREET INTO TAXI RANK.

2.NARROWTEX INTO LOSKOP ROAD.

3.MASONITE INTO BROOMCLIFFE ROAD.

4.MASONITE INTO BANK ROAD 5.MOSAIC INTO BANK ROAD.

12.17

2202EN2202EN00050217 - CONDITIONS/RESTRICTIONS

1. PASSENGERS MAY BE PICKED UP AND / OR SET DOWN ONLY DESIGNATED TAXI RANKS OR TAXI STOPS, WHICH SHALL EXCLUDE BUS STOPS.

2. ON THE INBOUND TRIP TO DURBAN, PIETERMARITZBURG, EMPANGENI, VEREENIGING, VRYHEID, LADYSMITH, QWAQWA, NEWCASTLE, AND JOHANNESBURG NO PASSENGERS MAY BE PICKED UP ENROUTE FROM LEAVING THE MAGISTERIAL OF ESCOURT UNTIL REACHING THE DESTINATION RANK.
3. ON THE RETURN TRIP TO DUNDEE, NO PASSENGERS MAY BE SET DOWN UNTIL REACHING THE MAGISTERIAL DISTRICT OF ESCOURT.

4. ENTRY OR RANKING ON PRIVATE PROPERTY IS NOT PERMITTED WITHOUT THE WRITTEN PERMISSION OF THE LANDLORD, A COPY OF WHICH MUST BE SUPPLIED TO THE BOARD BEFORE UPLIFTING THE OPERATING LICENCE

5. WITHOUT HAVING ENTERED INTO AN AGREEMENT WITH THE OTHER OPERATORS ON A COMMON ROUTE, AS CONTEMPLATED BY SECTION 88 (2)

5. WITHOUT HAVING ENTERED INTO AN AGREEMENT WITH THE OTHER OPERATORS ON A COMMON ROUTE, AS CONTEMPLATED BY SECTION 88 (2) (B) OF ACT 22 OF 2000, PICKING UP OR SETTING DOWN OF PASSENGERS ON SUCH ROUTE IS NOT PERMITTED. A COPY OF SUCH AGREEMENT MUST BE SUPPLIED TO THE BOARD.

6. AT RANKS, WHETHER ON-STREET OR OFF-STREET, ONLY THE TAXIS THAT CAN BE ACCOMMODATED IN THE DEMARCATED AREA MAY OCCUPY THE RANK, EXCESS VEHICLES MUST HOLD ELSEWHERE AT DESIGNATED HOLDING ARREARS.

7. RANK PERMITS OR LETTERS OF AUTHORITY MUST BE PRODUCED WHEN UPLIFTING, IN RESPECT OF ALL RANKS IN MUNICIPAL ARREARS, IN PARTICULAR MAJOR TOWNS AND CITIES AND IN PARTICULAR IN RESPECT OF INTER-PROVINCIAL DESTINATIONS.

8. THE VEHICLE MUST BE COVERED BY MOTOR VEHICLE INSURANCE AS WELL AS PERSONAL LIABILITY INSURANCE.

9. THE ALLOCATION OF ANY ROUTE OR PORTION OF HE ROUTE IS SUBJECT TO THE CONDITION THAT HAS BEEN APPROVED AND ALLOCATED IN GOOD FAITH AND SUCH ROUTE WILL BE INVALID SHOULD IT TRANSPIRE THAT THE ROUTE OR PORTION THEREOF WILL, OR HAS CAUSED CONFLICT DUE TO IT HAVING BEEN APPROVED BASED ON INCORRECT OR FALSE INFORMATION SUPPLIED TO THE BOARD, OR AS A RESULT OF AN ERROR. IN SUCH INSTANCE THE OPERATING LICENCE MUST BE RETURNED TO THE BOARD FOR CORRECTION.

2202EN2203BL10050215 - ESTCOURT TO ZWELISHA: 12.18

FROM APPROVED TAXI RANK IN ZWELITSHA LOCATION AND TURN LEFT INTO P29 NTABAMHLOPHE ROAD LOADING AND OFFLOADING ALONG THE WAY. UP TO WEMBEZI, PROCEED ALONG P29, INTO MARTIN ROAD, HELLET ROAD, RICHMOND ROAD, CONNOR STREET, TURN INTO ALEXANDRA STREET INTO TAXI RANK AND RETURN ALONG THE FORWARD ROUTE IN REVERSE.

12.19

KZPRERC2796246 - ESTCOURT TO KHWEZI FROM APPROVED TAXI RANK IN ESTCOURT WITH PASSENGERS TURN RIGHT INTO ALEXANDRA STREET CROSSING ROBOTS TURN RIGHT PATERSON STREET, LEFT INTO ALBERT STREET DROP/PICK ALONG LEFT LORNE STREET CROSSING THE BRIDGE DROP/PICK PROCEED, TURN LEFT KEMPS ROAD, PROCEED STRAIGHT THEN RIGHT UNNAMED ROAD TO KHWEZI DROPPING OFF PASSENGERS AND PICKING UP PASSENGERS ALONG ROAD IN REVERSE ROUTES TO ESTCOURT TAXI RANK.
ALTERNATIVE BACKWARD ROUTE:

ARCHIVATIVE DOCUMENT TO THE PASSENGERS INTO LEFT KEMPS ROAD, TURN RIGHT R103 CROSSING THE BRIDGE BECOMES LORNE STREET STRAIGHT TILL HARDING STREET LEFT ALBERT STREET RIGHT PHILIP STREET THEN RIGHT INTO APPROVED TAXI RANK IN ESTCOURT DROPPING/PICKING PASSENGERS.



LGKZNG43-2023-JAN

**REGION: ALL** 

Application Number: APP0149181

Applicant: SI PHOSWA 3) ID NO. 6509285375089 Association: NOT AVAILABLE

**Existing Licence Holder:** NOT APPLICABLE **ID NO.** NOT APPLICABLE 5)

Type of application: NEW OPERATING LICENCE 7)

Vehicle Type: MINIBUS 9) Region: UMGUNGUNDLOVU 11)

12.1

**Applicant Address:** 4)

Gazette Number: LGKZNG43-2023-JAN

P O BOX 2928 PIETERMARITZBURG

Existing Licence Holder Address: NOT APPLICABLE 6)

Operating Licence Number: NOTAVAILABLE 8)

1 X 15 (SEATED) + 0 (STANDING) 10)

KZPRERC2897137 - SCHOLARS AND THEIR PERSONAL EFFECTS:
HOUSE 20593 GEZUBUSO LOCATION TO KWAQANDA PRIMARY SCHOOL
FROM HOUSE 20593 GEZUBUSO LOCATION, PICK UP TEN LEARNERS AND THEN PROCEED TO BULWER MAIN ROAD AND THEN TURN LEFT ONTO
BULWER MAIN ROAD, PICK UP FIVE LEARNERS AND PROCEED TOWARDS TOWN (PMB CENTRAL) AND DROP OFF AT ENATHI PRIMARY SCHOOL
PROCEED WITH BULWER MAIN ROAD AND DROP AT ENZAMUWEMI HIGH SCHOOL AND PROCEED BACK TO BULWER MAIN ROAD AND TURN RIGHT TO
20593 AND PICK UP SIX LEARNERS AND PROCEED BACK TO BULWER MAIN ROAD AND PROCEED RIGHT TO BULWER MAIN ROAD AND PICK UP NINE
LEARNERS AND TURN LEFT TO KWAQANDA ROAD AND DROP OFF AT KWAQANDA PRIMARY SCHOOL. DESTINATION IS REACHED AT 07:45AM.

2)

2)

4)

6)

8)

10)



## GAZETTE

LGKZNG43-2023-JAN

**REGION: ALL** 

Gazette Number: LGKZNG43-2023-JAN

**Existing Licence Holder Address:** 

1 X 15 (SEATED) + 0 (STANDING)

**Operating Licence Number: NOTAVAILABLE** 

Applicant Address:

NOT APPLICABLE

**ESTCOURT** 

Application Number: APP0149182 1)

Applicant: PM HADEBE 3) ID NO. 5610160748084

Association: ESTCOURT DISTRICT TAXI ASSOCIATION

**Existing Licence Holder:** NOT APPLICABLE **ID NO.** NOT APPLICABLE 5)

Type of application: NEW OPERATING LICENCE 7)

Vehicle Type: MINIBUS 9)

Region: UTHUKELA 11)

12.1 2202EK2202EN00050211 - WEMBEZI TO ESCOURT

> FROM APPROVED TAXI RANK IN WEMBEZI TO APPROVED TAXI RANK IN ESCOURT AND WEMBEZI RANK, INTO LONGHOMES, MAHHASHINI, KHWEZI, V. Q. DEPO, FIVE ROOM, NKWEZELA, TURN LEFT TO LOCKSLOY, NEWLANDS, LOADING AND OFFLOADING AND TURN INTO C SECTION LOADING AND OFFLOADING TURN RIGHT INTO P29 NTABAMHLOPHE ROAD INTO MARTIN ROAD, HELLET ROAD, CONNOR STREET AND TURN LEFT INTO ALEXANDRA STREET INTO TAXI RANK, OFFLOADING AND LOADING AND RETURN ALONG THE FORWARD ROUTE IN REVERSE.

ALTERNATIVE ROUTE

FROM P29 NTABAMHLOPHE ROAD, INTO HARRY MILLER ROAD, SUBWAY ROAD, ALBERT STREET, PHILLIP STREET, AND TURN RIGHT INTO ALEXANDRA STREET INTO TAXI RANK. OFFLOADING, LOADING AND RETURN THE FORWARD ROUTE IN REVERSE.

SETTING DOWN AND PICKING UP PASSENGERS:

1. BACON FACTORY ROAD R103 INTO CONNOR STREET INTO ALEXANDRA STREET INTO TAXI RANK.

NARROWTEX INTO LOSKOP ROAD. MASONITE INTO BROOMCLIFFE ROAD. MASONITE INTO BANK ROAD.

MOSAIC INTO BANK ROAD

12.2 2202EN2202DR10050199 - HLATHIKHULU TO MOOI RIVER

> FROM HLATHIKHULU TAXI RANK, INTO P169, PROCEED TO P1-7, INTO K. P. X. 0088 MOOI RIVER TAXI RANK AND RETURN ALONG THE FORWARD ROUTE IN REVERSE

12.3 2202EN2202EN00050177 - CHARTER: FROM ESTCOURT TAXI RANK TO POINT WITHIN THE PROVINCE KZN ONLY. NO PICKING OR SETTING DOWN OF

2202EN2202EN00050181 - CORNFIELDS TO ESCOURT 12.4

FROM APPROVED TAXI RANK IN CORNFIELDS ALONG D489 LEFT INTO R74, LEFT INTO R103, INTO LORNE STREET, INTO HARDING STREET, INTO ALEXANDRA STREET TO APPROVED TAXI RANK IN ALEXANDRA STREET AND RETURN ALONG THE FORWARD ROUTE IN REVERSE (SUBJECT TO RESTRICTION NUMBER 5, PICKING UP AND SETTING DOWN ENROUTE).

FROM APPROVED TAXI RANK IN FRERE, TURN RIGHT INTO R103, INTO LORNE STREET, INTO HARDING STREET, TURN INTO ALEXANDRA STREET INTO PROM APPROVED TAXI HANK IN FIERE, TURN RIGHT INTO HIGS, INTO LORNE STREET, INTO HARDINI
APPROVED TAXI RANK IN ALEXANDRA STREET AND RETURN ALONG FORWARD ROUTE IN REVERSE.
SETTING DOWN AND PICKING UP PASSENGERS.

1. BACON FACTORY ROAD R103 INTO CONNOR STREET INTO ALEXANDRA STREET INTO TAXI RANK.
2. NARROWTEX INTO LOSKOP ROAD.
3. MASONITE INTO BROOMCLIFFE ROAD.
4. MASONITE INTO BANK ROAD.

5. MOSAIC INTO BANK ROAD.

12.5

2202EN2202EN00050182 - DUTCH GOODHOME - ESTCOURT FROM APPROVED TAXI RANK IN D1246, DUTCH GOODHOME TURN RIGHT TO P29 LOADING TOWARDS ESCOURT PASS UMTSHEZI HIGH SCHOOL, PROCEED ALONG P29 OFFLOADING, PASS SHAYAMOYA, NEWLANDS, LOCKSLOY, WEMBEZI TOWNSHIP ALONG P29 INTO MARTIN ROAD, HELLET ROAD, RICHMOND ROAD, CONNOR STREET, TURN LEFT TO ALEXANDRA STREET INTO TAXI RANK OFFLOAD AND LOAD AND RETURN ALONG FORWARD ROUTE IN REVERSE.

ALTERNATIVE ROUTE

FROM P29 INTO HARRY MILLER ROAD, ALBERT STREET, INTO PHILLIP STREET AND ALONG ALEXANDRA STREET, INTO TAXI RANK

12.6

2202EN2202EN00050183 - ESTCOURT TO MABHALONINI FROM APPROVED TAXI RANK IN MABHALONINI, INTO AND ALONG R103, INTO DRUMMOND ROAD, LEFT INTO ALBERT STREET, RIGHT INTO PHILLIP STREET, INTO ALEXANDRA STREET, INTO ALEXANDRA STREET TAXI RANK AND RETURN ALONG THE FORWARD ROUTE IN REVERSE.

12.7 2202EN2202EN00050184 - ESIGODLWENI TO ESTCOURT

22/02EN/20/2EN/00/0344 - ESIGUDLWENI 10 ESTGUDHT FROM APPROVED TAXI RANK IN ESIGODLWENI, INTO R17, INTO AND ALONG R103, INTO LORNE STREET, INTO HARDING STREET, INTO ALEXANDRA STREET, INTO ALEXANDRA TAXI RANK AND RETURN ALONG FORWARD ROUTE IN REVERSE.



LGKZNG43-2023-JAN

**REGION: ALL** 

#### 12.8 2202EN2202EN00050198 - HLATHIKHULU TO ESCOURT

FROM APPROVED TAXI RANK IN HLATHIKHULU INTO C1326, INTO P391, ALONG D1240, PROCEED ALONG P28-9 VIA NHLALAKAHLE NTABAMHLOPHE POLICE STATION, TURN TO P29 LOADING ALONG THE ROUTE UP DUTCH GOODHOME, OFFLOADING ONLY ALONG P29 INTO MARTIN ROAD, HELLET ROAD, RICHMOND ROAD, CONNOR STREET, TURN LET INTO ALEXANDRA STREET INTO TAXI RANK ESCOURT AND RETURN ALONG FORWARD ROUTE IN REVERSE.

SROM APPROVED TAXI RANK IN HLATHIKHULU P170, INTO R103, INTO DRUMMOND ROAD, INTO ALBERT STREET INTO HARDING STREET, INTO ALEXANDRA STREET RANK ESCOURT, DIRECT AND RETURN

ONION TROM APPROVED TAXI RANK IN HLATHIKHULU P171 INTO R103, INTO P29, HARRY MILLER ROAD, SUBWAY ROAD, ALBERT STREET, PHILLIP STREET, ALONG ALEXANDRA STREET INTO TAXI RANK ESCOURT AND RETURN.

FROM APPROVED TAXI RANK IN HLATHIKHULU INTO P28 JOIN P379, PASSING KWADLAMINI, KWANDABA, JOIN P29, PROCEED TO HARRY MILLER ROAD, SUBWAY ROAD, INTO ALBERT STREET, PHILLIP STREET, ALEXANDRA STREET, INTO TAXI RANK ESCOURT. OFFLOADING, LOADING AND RETURN.

SETTING DOWN AND PICKING UP PASSENGERS:

- 1. BACON FACTORY ROAD R103 INTO CONNOR STREET INTO ALEXANDRA STREET INTO TAXI RANK.
- 2. NARROWTEX INTO LOSKOP ROAD; 3. MASONITE INTO BROOMCLIFFE ROAD; 4. MASONITE INTO BANK ROAD; AND
- MOSAIC INTO BANK ROAD.

#### 2202EN2202EN00050201 - ESCOURT HOSTEL TO ESCOURT 12.9

FROM ESCOURT TAXI RANK INTO ALEXANDRA STREET, RIGHT INTO HARDING STREET, LEFT INTO ALBERT STREET, INTO EXTENSION ROAD, INTO DRUMMOND ROAD, LEFT INTO LORNE STREET, INTO R103, LEFT INTO KEMPS ROAD AND PROCEED TO THE HOSTEL TAXI RANK AND RETURN ALONG THE FORWARD ROUTE IN REVERSE

### 12.10

2202EN2202EN00050203 - ESTCOURT TO KWA-DLAMINI FROM APPROVED TAXI RANK IN KWA-DLAMINI INTO P379 LOADING AND OFFLOADING INTO EMTSHEZI HIGH SCHOOL AND TURN RIGHT INTO P29 NTABAMHLOPHE ROAD, OFFLOADING ONLY, PASS SHAYAMOYA, NEWLANDS, LOCKSLOY AND WEMBEZI, INTO MARTIN ROAD, HELLET ROAD, RICHMOND ROAD, CONNOR STREET, TURN LEFT INTO ALEXANDRA STREET INTO TAXI RANK AND RETURN THE FORWARD ROUTE IN REVERSE.

FROM P29 INTO HARRY MILLER ROAD, SUBWAY ROAD, ALBERT STREET, PHILLIP STREET, ALONG ALEXANDRA STREET INTO TAXI RANK OFFLOADING, LOADING AND RETURN.

FROM P29 INTO HARRY MILLER ROAD, SUBWAY ROAD, ALBERT STREET, PHILLIP STREET, ALONG ALEXANDRA STREET INTO TAXI RANK OFFLOADING, LOADING AND RETURN.

### 2202EN2202EN00050204 - MHUBHENLTO ESTCOURT 12.11

2202EN2202EN00050204 - MHUBHENI TO ESTCOURT
FROM MHUBHENI TAXI RANK INTO D1381 LOADING AND OFFLOADING ALONG THE WAY. PASS GREYSTONE, HILTON FARM, WEMBEZI OFFLOADING
AND TURN RIGHT INTO P29 NTABAMHLOPHE ROAD, OFFLOADING, INTO MARTIN ROAD, HELLET ROAD, RICHMOND ROAD, CONNOR STREET, AND
TURN LEFT INTO ALEXANDRA STREET INTO TAXI RANK AND RETURN ALONG THE FORWARD ROUTE IN REVERSE.
FROM MHUBHENI ALONG P17, DALTON, LOADING AND OFFLOADING ALONG THE WAY, PASS GREYSTONE, BLUE HAZE, INTO P29 NTABAMHLOPHE

ROAD, INTO MARTIN ROAD, HELLET ROAD, CONNOR STREET, AND TURN LEFT INTO ALEXANDRA STREET, INTO TAXI RANK, OFFLOADING, LOADING AND RETURN

FROM P29 INTO HARRY MILLER ROAD, RIGHT INTO SUBWAY ROAD, RIGHT INTO ALBERT STREET, LEFT INTO PHILLIP STREET, INTO ALEXANDRA STREET, INTO THE TAXI RANK AND RETURN.

FROM P29. INTO HARY MILLER ROAD, INTO SUBWAY ROAD,INTO ALBERT STREET INTO PHILLIPS STREET INTO ALEXANDRA STREET INTO TAXI RANK AND RETURN

12.12 2202EN2202EN00050205 - MDWEBU TO ESCOURT

> FROM APPROVED TAXI RANK IN NDWEBU INTO AND ALONG D1382, LEFT INTO P29, PASS EMTSHEZI HIGH SCHOOL, SHAYAMOYA, NEWLANDS, LOCHSLOY, WEMBEZI, INTO MARTIN ROAD, HELLET ROAD, RICHMOND ROAD, CONNOR STREET, LEFT INTO ALEXANDRA STREET, INTO TAXI RANK AND RETURN ALONG THE FORWARD IN REVERSE

### 12.13 2202EN2202EN00050206 - PHAPHAKHULU TO ESCOURT

FROM APPROVED TAXI RANK IN PHAPHAKHULU INTO SAGITTARIUS AVENUE. PHAPHAKHULUINTO R74. WEENEN ROAD AND LEET TO ESIGODI WENI LOADING AND OFFLOADING AND TURN RIGHT INTO R74, INTO R103, INTO LORNE STREET, INTO HARDING STREET AND TURN RIGHT INTO ALEXANDRA STREET INTO THE TAXI RANK, OFFLOADING, LOADING AND RETURN ALONG THE FORWARD ROUTE IN REVERSE.

### 12.14 2202EN2202EN00050207 - SHAYAMOYA TO ESCOURT

FROM APPROVED TAXI RANK IN KWA-XABA STORE, INTO BOSHI, INTO SHAYAMOYA A, INTO SHAYAMOYA B, RIGHT INTO P29, NTABAMHLOPHE ROAD, LOADING AND OFFLOADING, PASS SHAYAMOYA, NEWLANDS, LOCHSLOY, WEMBEZI, OFFLOADING ONLY, INTO MELLET ROAD, RICHMOND ROAD, CONNOR STREET, INTO ALEXANDRA STREET INTO THE TAXI RANK. OFFLOADING, LOADING AND RETURN ALONG THE FORWARD ROUTE IN REVERSE.

## ALTERNATIVE ROUTE

FROM P29 INTO HARRY MILLER ROAD, SUBWAY ROAD, ALBERT STREET, ALONG ALEXANDRA STREET INTO THE TAXI RANK AND RETURN ALONG THE FORWARD ROUTE IN REVERSE.

SETTING DOWN AND PICKING UP PASSENGERS:

1.BACON FACTORY ROAD R103 INTO CONNOR STREET INTO ALEXANDRA

STREET INTO TAXI RANK.

2.NARROWTEX INTO LOSKOP ROAD.

3.MASONITE INTO BROOMCLIFFE ROAD.

4 MASONITE INTO BANK BOAD

5.MOSAIC INTO BANK ROAD



LGKZNG43-2023-JAN

**REGION: ALL** 

12.15

2202EN2202EN00050208 - ESTCOURT TO ESTCOURT
FROM APPROVED TAXI RANK IN MVUNDLWENI KWANDABA, MHLUNGWINI SCHOOL, A 1416, LOADING AND OFFLOADING INTO EMTSHEZI HIGH
SCHOOL, INTO P29, NTABAMHLOPHE ROAD, OFFLOADING ONLY PASS SHAYAMOYA, NEWLANDS, LOCKSLOY, WEMBEZ INTO A MARTIN ROAD, HELLET ROAD, RICHMOND ROAD, CONNOR STREET AND TURN LEFT INTO ALEXANDRA STREET INTO THE TAXI RANK, OFFLOADING AND LOADING AND RETURN ALONG THE FORWARD ROUTE IN REVERSE.

ROM P29 INTO HARRY MILLER ROAD, SUBWAY ROAD, ALBERT STREET ALONG ALEXANDRA STREET, INTO THE TAXI RANK, OFFLOADING, LOADING AND RETURN.

2202EN2202EN00050210 - SOBABILI TO ESCOURT

FROM APPROVED TAXI RANK IN SOBABILI, INTO AND ALONG D1241, LEFT INTO P29 NTABAMHLOPHE ROAD LOADING AND OFFLOADING. PASS EMTSHEZI HIGH SCHOOL, SHAYAMOYA, NEWLANDS, LOCHSLOY, WEMBEZI INTO MARTIN ROAD, HELLET ROAD, RICHMOND ROAD, CONNOR STREET, TURN LEFT INTO ALEXANDRA STREET INTO THE TAXI RANK AND RETURN ALONG THE FORWARD ROUTE IN REVERSE.

ALTRERANTIVE ROUTE

FROM P29 INTO HARRY MILLER ROAD, SUBWAY ROAD, ALBERT STREET, PHILLIP STREET ALONG ALEXANDRA STREET INTO THE TAXI RANK AND RETURN

SETTING DOWN AND PICKING UP PASSENGERS:

1.BACON FACTORY ROAD R103 INTO CONNOR STREET INTO ALEXANDRA

STREET INTO TAXI RANK.

2.NARROWTEX INTO LOSKOP ROAD.

3.MASONITE INTO BROOMCLIFFE ROAD.

4.MASONITE INTO BANK ROAD 5.MOSAIC INTO BANK ROAD.

12.17

2202EN2203BL10050215 - ESTCOURT TO ZWELISHA:
FROM APPROVED TAXI RANK IN ZWELITSHA LOCATION AND TURN LEFT INTO P29 NTABAMHLOPHE ROAD LOADING AND OFFLOADING ALONG THE
WAY. UP TO WEMBEZI, PROCEED ALONG P29, INTO MARTIN ROAD, HELLET ROAD, RICHMOND ROAD, CONNOR STREET ,TURN INTO ALEXANDRA STREET INTO TAXI RANK AND RETURN ALONG THE FORWARD ROUTE IN REVERSE.

12.18

KZPRERC2796246 - ESTCOURT TO KHWEZI FROM APPROVED TAXI RANK IN ESTCOURT WITH PASSENGERS TURN RIGHT INTO ALEXANDRA STREET CROSSING ROBOTS TURN RIGHT PATERSON STREET, LEFT INTO ALBERT STREET DROP/PICK ALONG LEFT LORNE STREET CROSSING THE BRIDGE DROP/PICK PROCEED, TURN LEFT KEMPS ROAD, PROCEED STRAIGHT THEN RIGHT UNNAMED ROAD TO KHWEZI DROPPING OFF PASSENGERS AND PICKING UP PASSENGERS ALONG ROAD IN

REVERSE ROUTES TO ESTCOURT TAXI RANK.

ALTERNATIVE BACKWARD ROUTE:

FROM KHWEZI UNNMAED ROADS WITH PASSENGERS INTO LEFT KEMPS ROAD, TURN RIGHT R103 CROSSING THE BRIDGE BECOMES LORNE STREET

STRAIGHT TILL HARDING STREET LEFT ALBERT STREET RIGHT PHILIP STREET THEN RIGHT INTO APPROVED TAXI RANK IN ESTCOURT

DROPPING RICHING BASSENGERS



LGKZNG43-2023-JAN

**REGION: ALL** 

**Application Number:** APP0149183 1)

3) Applicant: BA NGCOBO ID NO. 6112285663081

Association: IMBALI UNIT 13 AND 15 TAXI ASSOCIATION

Existing Licence Holder: SS NGCOBO 5)

Type of application: NORMAL TRANSFER

**ID NO**. 6705055489080

Gazette Number: LGKZNG43-2023-JAN 2)

Applicant Address: 4) O BOX 423 **PLEASSISLAER** 

**Existing Licence Holder Address:** 6)

P O BOX 423 PLESI AAR PIETERMARITZBURG

Operating Licence Number: LGKZN0403002737

1 X 15 (SEATED) + 0 (STANDING) 10)

Vehicle Type: MINIBUS 9)

Region: UMGUNGUNDLOVU 11)

12.1 22069J22068T00052428 - IMBALI 13 & 15 TO PIETERMARITZBURG

7)

INBOUND: FROM EKUTHULENI ROAD TERMINUS (KPE0195) TO SLATTER STREET TAXI TERMINAL (KPC0023).

FROM: EKUTHULENI, SAMELA, PHEZULU, NOZULU, SAMELA, EKUTHULENI, ROUTE9, WILLOWFONTEIN, F.J. SITHOLE, SUTHERLAND, MOSES MABHIDA (EDENDALE), LANGALIBALELE (LONGMARKET), RETIEF, PIETERMARITZ, SLATTER STREET.

8)

OUTBOUND: FROM SLATTER STREET TAXI TERMINAL (KPC0023) TO EKUTHULENI ROAD TERMINUS (KPE0195).

FROM: PIETERMARITZ, PINE, MOSES MABHIDA (EDENDALE), SUTHERLAND, F.J. SITHOLE, WILLOWFONTEIN, ROUTE 9, EKUTHULENI.

ALTERNATE ROUTINGS

OUTBOUND:

A. FROM PIETERMARITZ, WEST STREET BUS / TAXI STATION, WEST, JABU NDLOVU (LOOP), MOSES MABHIDA (EDENDALE), SUTHERLAND, F.J. SITHOLE, WILLOWFONTEIN ROUTE 9, EKUTHULENI.
B. FROM .PIETERMARITZ, WEST STREET BUS / TAXI STATION, WEST, BURGER, MOSES MABHIDA (EDENDALE), SUTHERLAND, F.J. SITHOLE, WILLOWFONTEIN, ROUTE 9, EKUTHULENI.
C. FROM PIETERMARITZ, WEST STREET BUS / TAXI STATION, WEST, PRINCE ALFRED, CAMPSDRIFT, MOSES MABHIDA (EDENDALE), SUTHERLAND, F.J. SITHOLE, WILLOWFONTEIN, ROUTE 9, EKUTHULENI.

12.2 22069J22068T00052426 - IMBALI TO PIETERMARITZBURG

PHASE 4

INBOUND. PHEZULU / NOZULU ROAD TERMINUS (KPE0006) TO SLATTER STREET TAXI TERMINAL (KPC0023).

FROM PHEZULU, N30, UNNAMED ROAD, N20, RETURN N30, PHEZULU, NOZULU, WILLOWFONTEIN, F.J. SITHOLE, SUTHERLAND, MOSES MABHIDA (EDENDALE), LANGALIBALELE (LONGMARKET), RETIEF, PIETERMARITZ, SLATTER STREET TAXI TERMINAL.

SLATTER STREET TAXI TERMINAL (KPC0023) TO PHEZULU / NOZULU ROAD TERMINUS. (KPE0006)

FROM SLATTER STREET, PIETERMARITZ, PINE, MOSES MABHIDA (EDENDALE), SUTHERLAND, F.J. SITHOLE, WILLOWFONTEIN, NOZULU, PHEZULU

ALTERNATE ROUTINGS.

OUTBOUND.

A. PIETERMARITZ, WEST STREET BUS / TAXI STATION, WEST, JABU NDLOVU (LOOP), MOSES MABHIDA (EDENDALE), SUTHERLAND, F.J. SITHOLE, WILLOWFONTEIN, ROUTE 9, ROUTE 6, N30, UNNAMED, N30, PHEZULU.

B. PIETERMARITZ, WEST STREET BUS / TAXI STATION, WEST, BURGER, MOSES MABHIDA (EDENDALE), SUTHERLAND, F.J. SITHOLE, WILLOWFONTEIN, ROUTE 9, ROUTE 6, N30, UNNAMED, PHEZULU.

C. PIETERMARITZ, WEST STREET BUS / TAXI STATION, WEST, PRINCE ALFRED, CAMPSDRIFT, MOSES MABHIDA (EDENDALE), SUTHERLAND, F.J. SITHOLE, WILLOWFONTEIN, ROUTE 9, ROUTE 6, N30, UNNAMED, N30, PHEZULU.

22069J22068T00052427 - IMBALI 13 & 15 TO PIETERMARITZBURG 12.3

STOCKS PHASE 2,3 & 4

INBOUND: FROM PHEZULU / NOZULU ROAD TERMINUS (KPE0006) TO SLATTER STREET TAXI TERMINAL (KPC0023).

FROM: PHEZULU, N42, UNNAMED ROAD, UNNAMED ROAD, RETURN UNNAMEND ROAD, N43, PHEZULU, NOZULU, WILLOFONTEIN F.J. SITHOLE, SUTHERLAND, MOSES MABHIDA (EDENDALE), LANGALIBALELE (LONGMARKET), RETIEF, PIETERMARITZ, SLATTER STREET.

OUTBOUND: FROM SLATTER STREET TAXI TERMINAL (KPC0023) TO PHEZULU / NOZULU ROAD TERMINUS(KPE0006)

FROM: PIETERMARITZ, PINE, MOSES MABHIDA (EDENDALE), SUTHERLAND, F.J. SITHOLE, WILLOWFONTEIN, NOZULU, PHEZULU.

ALTERNATE ROUTINGS

A. OUTBOUND FROM: PIETERMARITZ, WEST STREET BUS / TAXI STRATION, WEST, JABU NDLOVU (LOOP), MOSES MABHIDA (EDENDALE), SUTHERLAND, F.J. SITHOLE, WILLOWFONTEIN, NOZULU.

B. FROM: PIETERMARITZ, WEST STREET BUS/TAXI STATION, BURGER, MOSES MABHIDA (EDENDALE), SUTHERLAND, F. J. SITHOLE, WILLOWFONTEIN, NOZULU.

C. FROM: PIETERMARITZ, WEST STREET BUS/TAXI STATION, WEST, PRINCE ALFRED, CAMPSDRIFT, MOSES MABHIDA (EDENDALE), SUTHERLAND, F.J. SITHOLE, WILLOWFONTEIN, NOZULU



LGKZNG43-2023-JAN

**REGION: ALL** 

12.4 22069J22068T00052429 - IMBALI 13 & 15 TO PIETERMARITZBURG

HIBOUND: FROM EKUTHULENI ROAD TERMINUS (KPE0195) TO SLATTER STREET TAXI TERMINAL (KPC0023).

ROUTE: EKUTHULENI, NGCWE, HLOMUKA, NGCWE, EKUTHULENI, ROUTE 9, Q7,Q5,Q4, CEDAR, RETURN CEDAR, YELLOWOOD, CEDAR, Q7, ROUTE 9, WILLOFONTEIN, F.J. SITHOLE, SUTHERLAND, MOSES MABHIDA (EDENDALE ), LANGALIBALELE (LONGMARKET), RETIEF, PIETERMARITZ, SLATTER

OUTBOUND: FROM SLATTER STREET TAXI TERMINAL (KPC0023) TO EKUTHULENI ROAD TERMINUS (KPE0195)

ROUTE: PIETERMARITZ, PINE, MOSES MABHIDA (EDENDALE), SÚTHERLAND, F.J. SITHOLE, WILLOWFONTEIN, ROUTE9, EKUTHULENI.

ALTERNATE ROUTINGS

A. PIETERMARITZ, WEST STREET BUS / TAXI STATION, WEST, JABU NDLOVU (LOOP), MOSES MABHIDA (EDENDALE), SUTHERLAND, F.J. SITHOLE,

WILLOWFONTEIN, ROUTE 9, EKUTHULENI.

B. PIETERMARITZ, WEST STREET BUS/TAXI STATION, WEST, BURGER, MOSES MABHIDA (EDENDALE), SUTHERLAND, F.J. SITHOLE, WILLOWFONTEIN, ROUTE 9, EKUTHÚLENI.

C. PIETERMARITZ, WEST STREET BUS/TAXI STATION, WEST, PRINCE ALFRED, CAMPSDRIFT, MOSES MABHIDA (EDENDALE), SUTHERLAND, F.J. SITHOLE, WILLOWFONTEIN, ROUTE9, EKUTHULENI.

12.5 22069J22068T00052430 - IMBALI 13 & 15 TO PIETERMARITZBURG

5. SHAYAMOYA INBOUND: FROM PHEZULU / NOZULU ROAD TERMINUS (KPE0006) TO SLATTER STREET TAXI TERMINAL (KPC0023). ROUTE: PHEZULU, N30, SIWELA, N33, N31 PHEZULU, NOZULU, WILLOWFONTEIN, F.J. SITHOLE, SUTHERLAND, EDENDALE, LONGMARKET, RETIEF, PIETERMARITZ, SLATTER.

OUTBOUND: FROM SLATTER STREET TAXI TERMINAL (KPC0023) TO PHEZULU / NOZULU ROAD TERMINUS (KPE0006). ROUTE: PIETERMARITZ, PINE, MOSES MABHIDA (EDENDALE), SUTHERLAND, F.J. SITHOLE, WILLOWFONTEIN, NOZULU.

ALTERNATE ROUTINGS.

OUTBOUND

A. PIETERMARITZ, WEST STREET BUS / TAXI STATION, WEST, JABU NDLOVU (LOOP), MOSES MABHIDA (EDENDALE), SUTHERLAND, F.J. SITHOLE, WILLOFONTEIN, NOZULU.

B. PIETERMARITZ, WEST STREET BUS / TAXI STATION, WEST, PRINCE ALFRED, CAMSDRIFT, MOESES MABHIDA (EDENDALE), SUTHERLAND, F.J.

SITHOLE, WILLOWFONTEIN, NOZULU.
C. PIETERMARITZ, WEST STREET BUS / TAXI STATION, WEST, PRINCE ALFRED, CAMPSDRIFT, MOSES MABHIDA (EDENDALE), SUTHERLAND, F.J. SITHOLE, WILLOFONTEIN, NOZULU.



LGKZNG43-2023-JAN

**REGION: ALL** 

Gazette Number: LGKZNG43-2023-JAN

**Existing Licence Holder Address:** 

1 X 15 (SEATED) + 0 (STANDING)

Applicant Address:

NOT APPLICABLE

O BOX 187

WASBANK

Application Number: APP0149184 1)

3) Applicant: MMT DLAMINI ID NO. 8509115926083

Association: WAAIHOEK TAXI ASSOCIATION

Existing Licence Holder: NOT APPLICABLE 5)

**ID NO.** NOT APPLICABLE

7)

Vehicle Type: MINIBUS 9) Region: UTHUKELA 11)

12.1 2202DH2202DH00055740 - UITVAL TO LADYSMITH

Type of application: NEW OPERATING LICENCE 8) **Operating Licence Number: NOTAVAILABLE** 

2)

4)

6)

10)

FROM UITVAL TAXI RANK, ESAMBENENI, P361 KWAHLATHINI 1&2, THOLENI, SLANFORD DOUGLAS, MAHWENI HIGH SCHOOL, EZIHLABATHINI, TURN LEFT TO HELPMEKAAR ROAD , SGWEJE SECONDARY SCHOOL, BACK TO HELPMEKAAR ROAD TURN LEFT TO SOMSHOEK VAALKOP, SPANDIKRONI, BACK TO HELPMEKAAR ROAD TO EKUVUKENI TO WAAIHOEK NOQHAZA, FITTY PARK, BACK TO HELMEKAAR ROAD , JOIN N11, STRAIGHT TO CRAWSHAW STREET, TO LYLLE STREET TURN LEFT TO PLAZA TAXI RANK (DROP OFF), BACK LYLLE STREET TO ILLING ROAD TAXI RANK AND RETURN

ALTERNATIVE: FROM UITVAL TAXI RANK, ESAMBANENI P361, DOUGLAS MAWENI HIGH SCHOOL , EZIHLABATHINI, TURN LEFT TO HELPMEKAAR ROAD, SGWEJE SECONDARY SCHOOL BACK TO HELPMEKAAR ROAD, TURN LEFT TO SOMSHOEK, SPANDITHON, BACK TO HELPMEKAAR ROAD, TO EKUNUKENI, TO WAAIHOEK NOQHAZA, FITTY PARK, BACK TO HELPMEKAAR ROAD, STEDVILLE (DROP OFF), STRAIGHT TO CRAWSHAW STREET TO LYLLE STREET AND TURN TO PLAZA TAXI RANK (DROP OFF ONLY) BACK TO LYLLE STREET TO ILLINGS ROAD TACXI RANK AND RETURN.

12.2 2202DH2202DH00055744 - WAAIHOEK TO LADYSMITH

FROM WAAIHOEK NOQHAZA, TO HELPMEKAAR ROAD N11, CRAWSHAW, LYLLE STREET, TURN TO PLAZA TAXI RANK (DROP OFF ONLY), BACK TO LYLLE STREET, TO ILLING ROAD TAXI RANK AND RETURN ALONG THE SAME ROUTE.

ALTERNATIVE :FROM WAAIHOEK NOQHAZA, TO HELPMEKAAR, TO SHEPSTONE ROAD, TURN LEFT TO FAIRDOUGH STREET, TURN RIGHT TO HYDE STREET INTO C.F.C.C, BACK TO HYDE STREET AND FAIRDOUGH STREET , LEFT TO EGERTON STREET, RIGHT DIAMANA STREET, CONVENT STREET TURN RIGHT TO MURCHISON STREET, TURN LEFT TO ALEXANDRA STREET AND CROSS MURCHISON TO PORT ROAD, LEFT TO BATTERY STREET , TO HOSPITAL BACK TO ILLING ROAD TAXI RANK AND RETURN ALONG THE SAME ROUTE. (ONLY DROP OFF).

KZPRERC2744061 - FROM UITVAL TAXI RANK, ESAMBENENI, P361 KWAHLATHINI 1&2, THOLENI, SLANFORD DOUGLAS, MAHWENI HIGH SCHOOL, EZIHLABATHINI, TURN LEFT TO HELPMEKAAR ROAD , SGWEJE SECONDARY SCHOOL, BACK TO HELPMEKAAR ROAD TURN LEFT TO SOMSHOEK VAALKOP, SPANDIKRONI, BACK TO HELPMEKAAR ROAD TO EKUVUKENI TO WAAIHOEK NOQHAZA, FITTY PARK, BACK TO HELMEKAAR ROAD , JOIN 12.3 N11, STANIGHT TO CRAWSHAW STREET, TO LYLLE STREET TURN LEFT TO PLAZA TAXI RANK (DROP OFF AND PICK UP), BACK LYLLE STREET TO ILLING ROAD TAXI RANK AND RETURN.

ILLING HOAD TAXI HANK AND HETUHN.
ALTERNATIVE: FROM UITVAL TAXI RANK, ESAMBANENI P361, DOUGLAS MAWENI HIGH SCHOOL, EZIHLABATHINI, TURN LEFT TO HELPMEKAAR ROAD,
SGWEJE SECONDARY SCHOOL BACK TO HELPMEKAAR ROAD, TURN LEFT TO SOMSHOEK, SPANDITHON, BACK TO HELPMEKAAR ROAD, TO
EKUVUKENI, TO WAAIHOEK NOQHAZA, FITTY PARK, BACK TO HELPMEKAAR ROAD, STEDVILLE (DROP OFF AND PICK UP), STRAIGHT TO CRAWSHAW
STREET TO LYLLE STREET AND TURN TO PLAZA TAXI RANK (DROP OFF AND PICK) BACK TO LYLLE STREET TO ILLINGS ROAD TAXI RANK AND
DETLIDIA

KZPRERC2758369 - EKUVUKENI TO LADYSMITH 12.4

NZPHERGZ/36369 - ENDVINENT ID LADTSMITH.
FROM EKUVUKENI TO WAAIHOEK, NOQHAZA, FITTY PARK TO HELPMEKAAR ROAD, STRAIGHT TO CRAWSHAW STREET TOLYLLE STREET, TURN LEFT
TO PLAZA RANK DROP OFF AND PICK UP PASSENGERS AND BACK TO LYLLE STREET TO ILLING STREET TAXI RANK AND RETURN ALONG THE SAME

12.5

KZPRERC2758418 - WAAIHOEK TO LADYSMITH FROM WAAIHOEK NOQHAZA TO HELPMEKAAR ROAD N11, CRAWSHAW, LYLLE STREET TURN TO PLAZA TAXI RANK DROP OFF AND PICK UP PASSENGERS BACK TO LYLLE STREET TO ILLING ROAD TAXI RANK AND RETURN ALONG THE SAME ROUTE.

FROM WAAIHOEK NOOHAZA TO HELPMEKAAR TO SHEPSTONE ROAD, TURN LEFT TO FAIRDOUGH STREET, TURN RIGHT TO HYDE STREET INTO C.F.C.C., BACK TO HYDE STREET AND FAIRDOUGH STREET, LEFT TO EGERTON STREET, RIGHT DIAMANA STREET, CONVENT STREET TURN RIGHT TO MURCHISON STREET, TURN LEFT TO ALEXANDRA STREET AND CROSS MURCHISON TO PORT ROAD, LEFT TO BATTERY STREET, TO HOSPITAL BACK TO ILLING ROAD TAXI RANK AND RETURN ALONG THE SAME ROUTE. (ONLY DROP OFF)



LGKZNG43-2023-JAN

**REGION: ALL** 

Application Number: APP0149185

Applicant: SI PHOSWA 3) ID NO. 6509285375089 Association: NOT AVAILABLE

Existing Licence Holder: NOT APPLICABLE 5)

**ID NO.** NOT APPLICABLE

Type of application: NEW OPERATING LICENCE 7)

Vehicle Type: MINIBUS 9)

Region: UMGUNGUNDLOVU 11)

2) Gazette Number: LGKZNG43-2023-JAN

4) **Applicant Address:** P O BOX 2928 PIETERMARITZBURG

Existing Licence Holder Address: NOT APPLICABLE 6)

Operating Licence Number: NOTAVAILABLE 8)

1 X 15 (SEATED) + 0 (STANDING) 10)

KZPRERC2897088 - SCHOLARS AND THEIR PERSONAL EFFECTS:
HOUSE 20593 GEZUBUSO LOCATION TO MOUNTAIN RISE PRIMARY SCHOOL
FROM HOUSE 20593 GEZUBUSO LOCATION AT 05:30 TO BULWER MAIN ROAD AND THE TURN RIGHT TO MAIN ROAD AND THEN GIBSON GATE ROAD
TURN LEFT UP UNTIL SEVONTEIN MAIN GATE AND THEN MAKE A U-TURN AT THE MAIN GATE AND THEN PICK UP 15 LEARNERS AND DRIVE ON
GIBSON GATE ROAD UNTIL BULWER MAIN ROAD AND THEN TURN RIGHT TO WARDS BULWER MAIN ROAD TOWARDS TOWN, TILL PINE STREET AND
THE DRIVE DOWN PINE STREET AND TURN RIGHT TO VICTORIA ROAD AND THEN TURN LEFT TO CHAPEL STREET AND DRIVE UP CLARIDON SCHOOL
TO DROP OFF AND THEN MAKE A U-TURN DRIVE DOWN CHAPELS STREET AND DRIVE DOWN VICTORIA ROAD, AND TURN RIGHT TO RETIEF STREET
AND THEN TURN LEFT TO CHURCH STREET AND DRIVE CHURCH UP UNTIL GREYTOWN ROAD DROP OFF AT FOREST HILL PRIMARY SCHOOL AND
THEN PROCEED TO GREYTOWN ROAD AND TURN RIGHT TO MOUNTAIN RISE AND DROP OFF AT MOUNTAIN RISE PRIMARY SCHOOL AND THE
DESTINATION IS REACH AT 07:05AM. 12.1 DESTINATION IS REACH AT 07:05AM.



LGKZNG43-2023-JAN

**REGION: ALL** 

	ARR	ovince of KwaZulu-Natal		HEGION. ALL			
1)	Application Number	: APP0149187	2)	Gazette Number: LGKZNG43-2023-JAN			
3)	Applicant: MS CWE ID NO. 62031253870 Association: IZINGO		4)	Applicant Address: P.O BOX 290 IZINGOLWENI 4260			
5)	Existing Licence Ho ID NO. NOT APPLICA	<b>Ider:</b> NOT APPLICABLE ABLE	6)	Existing Licence Holder Address: NOT APPLICABLE			
7)	Type of application:	NEW OPERATING LICENCE	8)	Operating Licence Number: NOTAVAILABLE			
9)	Vehicle Type: MINIB	US	10)	1 X 15 (SEATED) + 0 (STANDING)			
11)	Region: UGU-OGWI	Region: UGU-OGWINI					
12.1	21008S21004R100500	684 - IZINGOLWENI TO DURBAN					
		FROM APPROVED TAXI RANK IN IZINGOLWENI, TURN LEFT INTO N2-22, AND TURN LEFT INTO M4. PROCEED ALONG M4 TO DURBAN APPROVED TAXI RANK. OFFLOAD, LOAD AND RETURN ALONG THE FORWARD ROUTE IN REVERSE.					
12.2	21008S21008S00050687 - IZINGOLWENI TO EDEN STORE						
	FROM IZINGOLWENI REVERSE.	TAXI RANK TAKE P284 TO EDEN STORE APPROVED	TAXI RANK	. OFFLOAD, LOAD AND RETURN ALONG THE FORWARD ROUTE IN			
12.3	21008S21008S00050709 - IZINGOLWENI RURAL TO HARDING						
	FROM IZINGOLWENI TAXI RANK TURN LEFT TO N2-22.PROCEED ALONG N2-22 INTO HARDING TAXI RANK.OFFLOAD, LOAD AND RETURN ALONG THE FORWARD ROUTE IN REVERSE.						
12.4	21008S21008S00050719 - IZINGOLWENI TO MARGATE						
	FROM IZINGOLWENI TAXI RANK TAKE P284 AND TURN LEFT TO P732 AND STRAIGHT TO MARGATE TAXI RANK AND RETURN ALONG THE SAME ROUTE.						
12.5	21008S21008S00050736 - IZINGOLWENI TO ORIBI FLATS						
	FROM IZINGOLWENI TAXI RANK TURN TO N2-22 ORIBI FLATS AND RETURN ALONG THE SAME ROUTE.						
12.6	21008S21008S00050769 - IZINGOLWENI TO THONJENI / MAHLABATHINI.						
	FROM IZINGOLWENI TAXI RANK, TURN LEFT TO N2-22, TURN RIGHT TO D860 TO THONJENI / MAHLABATHINI AND RETURN ALONG THE SAME ROUTE.						
12.7	21008S21008S00050773 - IZINGOLWENI TO THUNGWA TAXI RANK.						
	FROM IZINGOLWENI FORWARD ROUTE IN		1084 TO TH	UNGWA TAXI RANK. OFFLOAD, LOAD AND RETURN ALONG THE			
12.8	21008S2100HE10050765 - IZINGOLWENI TO PORT SHEPSTONE TAXI RANK.						
	FROM IZINGOLWENI THE SAME ROUTE.	ROM IZINGOLWENI TAXI RANK TAKE P284, THEN TURN LEFT TO N2-22 STRAIGHT THROUGH TO PORT SHEPSTONE TAXI RANK AND RETURN ALONG HE SAME ROUTE.					
12.9	22064C2206LS10050681 - IZINGOLWENI TO CHIBINI						
		FROM APPROVED TAXI RANK IN IZINGOLWENI TURN RIGHT INTO P284,INTO N2,TURN LEFT INTO P58, TO CHIBINI TAXI RANK. OFF LOAD, LOAD AND RETURN ALONG THE FORWARD ROUTE IN REVERSE.					
12.10	2209WC2209WC00050609 - IZINGOLWENI TO GCILIMA BAMBULA						

FROM APPROVED TAXI RANK IN IZINGOLWENI, INTO P284. PROCEED ALONG P284 INTO APPROVED TAXI RANK BAMBULA TAXI RANK, TURN LEFT TO P732 ROAD TO GCILIMA TAXI RANK, OFFLOAD, LOAD AND RETURN ALONG THE FORWARD ROUTE IN REVERSE.



LGKZNG43-2023-JAN

**REGION: ALL** 

Application Number: APP0149188 Gazette Number: LGKZNG43-2023-JAN 1) 2) Applicant: PM HADEBE 3) 4) Applicant Address: ID NO. 5610160748084 Association: ESTCOURT DISTRICT TAXI ASSOCIATION **ESTCOURT Existing Licence Holder:** NOT APPLICABLE **ID NO.** NOT APPLICABLE **Existing Licence Holder Address:** 5) 6) NOT APPLICABLE Type of application: NEW OPERATING LICENCE **Operating Licence Number: NOTAVAILABLE** 7) 8) Vehicle Type: MINIBUS 1 X 15 (SEATED) + 0 (STANDING) 9) 10) Region: UTHUKELA 11) 12.1 2202EK2202EN00050211 - WEMBEZI TO ESCOURT FROM APPROVED TAXI RANK IN WEMBEZI TO APPROVED TAXI RANK IN ESCOURT AND WEMBEZI RANK, INTO LONGHOMES, MAHHASHINI, KHWEZI, V. Q. DEPO, FIVE ROOM, NKWEZELA, TURN LEFT TO LOCKSLOY, NEWLANDS, LOADING AND OFFLOADING AND TURN INTO C SECTION LOADING AND OFFLOADING TURN RIGHT INTO P29 NTABAMHLOPHE ROAD INTO MARTIN ROAD, HELLET ROAD, CONNOR STREET AND TURN LEFT INTO ALEXANDRA STREET INTO TAXI RANK, OFFLOADING AND LOADING AND RETURN ALONG THE FORWARD ROUTE IN REVERSE. ALTERNATIVE ROUTE FROM P29 NTABAMHLOPHE ROAD, INTO HARRY MILLER ROAD, SUBWAY ROAD, ALBERT STREET, PHILLIP STREET, AND TURN RIGHT INTO ALEXANDRA STREET INTO TAXI RANK. OFFLOADING, LOADING AND RETURN THE FORWARD ROUTE IN REVERSE.

- 1. BACON FACTORY ROAD R103 INTO CONNOR STREET INTO ALEXANDRA STREET INTO TAXI RANK.
- NARROWTEX INTO LOSKOP ROAD. MASONITE INTO BROOMCLIFFE ROAD. MASONITE INTO BANK ROAD.
- MOSAIC INTO BANK ROAD
- 12.2 2202EN2202DR10050199 - HLATHIKHULU TO MOOI RIVER

SETTING DOWN AND PICKING UP PASSENGERS:

FROM HLATHIKHULU TAXI RANK, INTO P169, PROCEED TO P1-7, INTO K. P. X. 0088 MOOI RIVER TAXI RANK AND RETURN ALONG THE FORWARD ROUTE IN REVERSE

- 12.3 2202EN2202EN00050177 - CHARTER: FROM ESTCOURT TAXI RANK TO POINT WITHIN THE PROVINCE KZN ONLY. NO PICKING OR SETTING DOWN OF
- 2202EN2202EN00050181 CORNFIELDS TO ESCOURT 12.4

FROM APPROVED TAXI RANK IN CORNFIELDS ALONG D489 LEFT INTO R74, LEFT INTO R103, INTO LORNE STREET, INTO HARDING STREET, INTO ALEXANDRA STREET TO APPROVED TAXI RANK IN ALEXANDRA STREET AND RETURN ALONG THE FORWARD ROUTE IN REVERSE (SUBJECT TO RESTRICTION NUMBER 5, PICKING UP AND SETTING DOWN ENROUTE).

FROM APPROVED TAXI RANK IN FRERE, TURN RIGHT INTO R103, INTO LORNE STREET, INTO HARDING STREET, TURN INTO ALEXANDRA STREET INTO PROM APPROVED TAXI HANK IN FRERE, TURN RIGHT INTO HIGS, INTO LORNE STREET, INTO HARDINI
APPROVED TAXI RANK IN ALEXANDRA STREET AND RETURN ALONG FORWARD ROUTE IN REVERSE.
SETTING DOWN AND PICKING UP PASSENGERS.

1. BACON FACTORY ROAD R103 INTO CONNOR STREET INTO ALEXANDRA STREET INTO TAXI RANK.

2. NARROWTEX INTO LOSKOP ROAD.

3. MASONITE INTO BROOMCLIFFE ROAD.

4. MASONITE INTO BANK ROAD.

- 5. MOSAIC INTO BANK ROAD.

12.5 2202EN2202EN00050182 - DUTCH GOODHOME - ESTCOURT FROM APPROVED TAXI RANK IN D1246. DUTCH GOODHOME TURN RIGHT TO P29 LOADING TOWARDS ESCOURT PASS UMTSHEZI HIGH SCHOOL.

PROCEED ALONG P29 OFFLOADING, PASS SHAYAMOYA, NEWLANDS, LOCKSLOY, WEMBEZI TOWNSHIP ALONG P29 INTO MARTIN ROAD, HELLET ROAD, RICHMOND ROAD, CONNOR STREET, TURN LEFT TO ALEXANDRA STREET INTO TAXI RANK OFFLOAD AND LOAD AND RETURN ALONG FORWARD ROUTE IN REVERSE.

ALTERNATIVE ROUTE

FROM P29 INTO HARRY MILLER ROAD, ALBERT STREET, INTO PHILLIP STREET AND ALONG ALEXANDRA STREET, INTO TAXI RANK

12.6

2202EN2202EN00050183 - ESTCOURT TO MABHALONINI FROM APPROVED TAXI RANK IN MABHALONINI, INTO AND ALONG R103, INTO DRUMMOND ROAD, LEFT INTO ALBERT STREET, RIGHT INTO PHILLIP STREET, INTO ALEXANDRA STREET, INTO ALEXANDRA STREET TAXI RANK AND RETURN ALONG THE FORWARD ROUTE IN REVERSE.

12.7 2202EN2202EN00050184 - ESIGODLWENI TO ESTCOURT

22/02EN/20/2EN/00/0344 - ESIGUDLWENI 10 ESTGUDHT FROM APPROVED TAXI RANK IN ESIGODLWENI, INTO R17, INTO AND ALONG R103, INTO LORNE STREET, INTO HARDING STREET, INTO ALEXANDRA STREET, INTO ALEXANDRA TAXI RANK AND RETURN ALONG FORWARD ROUTE IN REVERSE.



LGKZNG43-2023-JAN

**REGION: ALL** 

#### 12.8 2202EN2202EN00050198 - HLATHIKHULU TO ESCOURT

FROM APPROVED TAXI RANK IN HLATHIKHULU INTO C1326, INTO P391, ALONG D1240, PROCEED ALONG P28-9 VIA NHLALAKAHLE NTABAMHLOPHE POLICE STATION, TURN TO P29 LOADING ALONG THE ROUTE UP DUTCH GOODHOME, OFFLOADING ONLY ALONG P29 INTO MARTIN ROAD, HELLET ROAD, RICHMOND ROAD, CONNOR STREET, TURN LET INTO ALEXANDRA STREET INTO TAXI RANK ESCOURT AND RETURN ALONG FORWARD ROUTE IN REVERSE.

SROM APPROVED TAXI RANK IN HLATHIKHULU P170, INTO R103, INTO DRUMMOND ROAD, INTO ALBERT STREET INTO HARDING STREET, INTO ALEXANDRA STREET RANK ESCOURT, DIRECT AND RETURN

ONION TROM APPROVED TAXI RANK IN HLATHIKHULU P171 INTO R103, INTO P29, HARRY MILLER ROAD, SUBWAY ROAD, ALBERT STREET, PHILLIP STREET, ALONG ALEXANDRA STREET INTO TAXI RANK ESCOURT AND RETURN.

FROM APPROVED TAXI RANK IN HLATHIKHULU INTO P28 JOIN P379, PASSING KWADLAMINI, KWANDABA, JOIN P29, PROCEED TO HARRY MILLER ROAD, SUBWAY ROAD, INTO ALBERT STREET, PHILLIP STREET, ALEXANDRA STREET, INTO TAXI RANK ESCOURT. OFFLOADING, LOADING AND RETURN.

### SETTING DOWN AND PICKING UP PASSENGERS:

- 1. BACON FACTORY ROAD R103 INTO CONNOR STREET INTO ALEXANDRA STREET INTO TAXI RANK.
- 2. NARROWTEX INTO LOSKOP ROAD; 3. MASONITE INTO BROOMCLIFFE ROAD; 4. MASONITE INTO BANK ROAD; AND
- MOSAIC INTO BANK ROAD.

#### 2202EN2202EN00050201 - ESCOURT HOSTEL TO ESCOURT 12.9

FROM ESCOURT TAXI RANK INTO ALEXANDRA STREET, RIGHT INTO HARDING STREET, LEFT INTO ALBERT STREET, INTO EXTENSION ROAD, INTO DRUMMOND ROAD, LEFT INTO LORNE STREET, INTO R103, LEFT INTO KEMPS ROAD AND PROCEED TO THE HOSTEL TAXI RANK AND RETURN ALONG THE FORWARD ROUTE IN REVERSE

### 12.10

2202EN2202EN00050203 - ESTCOURT TO KWA-DLAMINI FROM APPROVED TAXI RANK IN KWA-DLAMINI INTO P379 LOADING AND OFFLOADING INTO EMTSHEZI HIGH SCHOOL AND TURN RIGHT INTO P29 NTABAMHLOPHE ROAD, OFFLOADING ONLY, PASS SHAYAMOYA, NEWLANDS, LOCKSLOY AND WEMBEZI, INTO MARTIN ROAD, HELLET ROAD, RICHMOND ROAD, CONNOR STREET, TURN LEFT INTO ALEXANDRA STREET INTO TAXI RANK AND RETURN THE FORWARD ROUTE IN REVERSE.

FROM P29 INTO HARRY MILLER ROAD, SUBWAY ROAD, ALBERT STREET, PHILLIP STREET, ALONG ALEXANDRA STREET INTO TAXI RANK OFFLOADING, LOADING AND RETURN.

FROM P29 INTO HARRY MILLER ROAD, SUBWAY ROAD, ALBERT STREET, PHILLIP STREET, ALONG ALEXANDRA STREET INTO TAXI RANK OFFLOADING, LOADING AND RETURN.

### 2202EN2202EN00050204 - MHUBHENLTO ESTCOURT 12.11

2202EN2202EN00050204 - MHUBHENI TO ESTCOURT
FROM MHUBHENI TAXI RANK INTO D1381 LOADING AND OFFLOADING ALONG THE WAY. PASS GREYSTONE, HILTON FARM, WEMBEZI OFFLOADING
AND TURN RIGHT INTO P29 NTABAMHLOPHE ROAD, OFFLOADING, INTO MARTIN ROAD, HELLET ROAD, RICHMOND ROAD, CONNOR STREET, AND
TURN LEFT INTO ALEXANDRA STREET INTO TAXI RANK AND RETURN ALONG THE FORWARD ROUTE IN REVERSE.
FROM MHUBHENI ALONG P17, DALTON, LOADING AND OFFLOADING ALONG THE WAY, PASS GREYSTONE, BLUE HAZE, INTO P29 NTABAMHLOPHE

ROAD, INTO MARTIN ROAD, HELLET ROAD, CONNOR STREET, AND TURN LEFT INTO ALEXANDRA STREET, INTO TAXI RANK, OFFLOADING, LOADING AND RETURN

FROM P29 INTO HARRY MILLER ROAD, RIGHT INTO SUBWAY ROAD, RIGHT INTO ALBERT STREET, LEFT INTO PHILLIP STREET, INTO ALEXANDRA STREET, INTO THE TAXI RANK AND RETURN.

FROM P29. INTO HARY MILLER ROAD, INTO SUBWAY ROAD,INTO ALBERT STREET INTO PHILLIPS STREET INTO ALEXANDRA STREET INTO TAXI RANK AND RETURN

### 12.12 2202EN2202EN00050205 - MDWEBU TO ESCOURT

FROM APPROVED TAXI RANK IN NDWEBU INTO AND ALONG D1382, LEFT INTO P29, PASS EMTSHEZI HIGH SCHOOL, SHAYAMOYA, NEWLANDS, LOCHSLOY, WEMBEZI, INTO MARTIN ROAD, HELLET ROAD, RICHMOND ROAD, CONNOR STREET, LEFT INTO ALEXANDRA STREET, INTO TAXI RANK AND RETURN ALONG THE FORWARD IN REVERSE

### 12.13 2202EN2202EN00050206 - PHAPHAKHULU TO ESCOURT

FROM APPROVED TAXI RANK IN PHAPHAKHULU INTO SAGITTARIUS AVENUE. PHAPHAKHULUINTO R74. WEENEN ROAD AND LEET TO ESIGODI WENI LOADING AND OFFLOADING AND TURN RIGHT INTO R74, INTO R103, INTO LORNE STREET, INTO HARDING STREET AND TURN RIGHT INTO ALEXANDRA STREET INTO THE TAXI RANK, OFFLOADING, LOADING AND RETURN ALONG THE FORWARD ROUTE IN REVERSE.

### 12.14 2202EN2202EN00050207 - SHAYAMOYA TO ESCOURT

FROM APPROVED TAXI RANK IN KWA-XABA STORE, INTO BOSHI, INTO SHAYAMOYA A, INTO SHAYAMOYA B, RIGHT INTO P29, NTABAMHLOPHE ROAD, LOADING AND OFFLOADING, PASS SHAYAMOYA, NEWLANDS, LOCHSLOY, WEMBEZI, OFFLOADING ONLY, INTO MELLET ROAD, RICHMOND ROAD, CONNOR STREET, INTO ALEXANDRA STREET INTO THE TAXI RANK. OFFLOADING, LOADING AND RETURN ALONG THE FORWARD ROUTE IN REVERSE.

## ALTERNATIVE ROUTE

FROM P29 INTO HARRY MILLER ROAD, SUBWAY ROAD, ALBERT STREET, ALONG ALEXANDRA STREET INTO THE TAXI RANK AND RETURN ALONG THE FORWARD ROUTE IN REVERSE.

### SETTING DOWN AND PICKING UP PASSENGERS:

1.BACON FACTORY ROAD R103 INTO CONNOR STREET INTO ALEXANDRA

STREET INTO TAXI RANK.

2.NARROWTEX INTO LOSKOP ROAD.

3.MASONITE INTO BROOMCLIFFE ROAD.

4 MASONITE INTO BANK BOAD

5.MOSAIC INTO BANK ROAD



LGKZNG43-2023-JAN

**REGION: ALL** 

12.15

2202EN2202EN00050208 - ESTCOURT TO ESTCOURT
FROM APPROVED TAXI RANK IN MVUNDLWENI KWANDABA, MHLUNGWINI SCHOOL, A 1416, LOADING AND OFFLOADING INTO EMTSHEZI HIGH
SCHOOL, INTO P29, NTABAMHLOPHE ROAD, OFFLOADING ONLY PASS SHAYAMOYA, NEWLANDS, LOCKSLOY, WEMBEZ INTO A MARTIN ROAD, HELLET ROAD, RICHMOND ROAD, CONNOR STREET AND TURN LEFT INTO ALEXANDRA STREET INTO THE TAXI RANK, OFFLOADING AND LOADING AND RETURN ALONG THE FORWARD ROUTE IN REVERSE.

ROM P29 INTO HARRY MILLER ROAD, SUBWAY ROAD, ALBERT STREET ALONG ALEXANDRA STREET, INTO THE TAXI RANK, OFFLOADING, LOADING AND RETURN.

2202EN2202EN00050210 - SOBABILI TO ESCOURT

FROM APPROVED TAXI RANK IN SOBABILI, INTO AND ALONG D1241, LEFT INTO P29 NTABAMHLOPHE ROAD LOADING AND OFFLOADING. PASS EMTSHEZI HIGH SCHOOL, SHAYAMOYA, NEWLANDS, LOCHSLOY, WEMBEZI INTO MARTIN ROAD, HELLET ROAD, RICHMOND ROAD, CONNOR STREET, TURN LEFT INTO ALEXANDRA STREET INTO THE TAXI RANK AND RETURN ALONG THE FORWARD ROUTE IN REVERSE.

ALTRERANTIVE ROUTE

FROM P29 INTO HARRY MILLER ROAD, SUBWAY ROAD, ALBERT STREET, PHILLIP STREET ALONG ALEXANDRA STREET INTO THE TAXI RANK AND RETURN

SETTING DOWN AND PICKING UP PASSENGERS:

1.BACON FACTORY ROAD R103 INTO CONNOR STREET INTO ALEXANDRA

STREET INTO TAXI RANK.

2.NARROWTEX INTO LOSKOP ROAD.

3.MASONITE INTO BROOMCLIFFE ROAD.

4.MASONITE INTO BANK ROAD 5.MOSAIC INTO BANK ROAD.

12.17

2202EN2203BL10050215 - ESTCOURT TO ZWELISHA:
FROM APPROVED TAXI RANK IN ZWELITSHA LOCATION AND TURN LEFT INTO P29 NTABAMHLOPHE ROAD LOADING AND OFFLOADING ALONG THE
WAY. UP TO WEMBEZI, PROCEED ALONG P29, INTO MARTIN ROAD, HELLET ROAD, RICHMOND ROAD, CONNOR STREET ,TURN INTO ALEXANDRA STREET INTO TAXI RANK AND RETURN ALONG THE FORWARD ROUTE IN REVERSE.

12.18

KZPRERC2796246 - ESTCOURT TO KHWEZI
FROM APPROVED TAXI RANK IN ESTCOURT WITH PASSENGERS TURN RIGHT INTO ALEXANDRA STREET CROSSING ROBOTS TURN RIGHT PATERSON
STREET, LEFT INTO ALBERT STREET DROP/PICK ALONG LEFT LORNE STREET CROSSING THE BRIDGE DROP/PICK PROCEED, TURN LEFT KEMPS
ROAD, PROCEED STRAIGHT THEN RIGHT UNNAMED ROAD TO KHWEZI DROPPING OFF PASSENGERS AND PICKING UP PASSENGERS ALONG ROAD IN
REVERSE ROUTES TO ESTCOURT TAXI RANK.
ALTERNATIVE BACKWARD ROUTE:
FROM KHWEZI UNNMAED ROADS WITH PASSENGERS INTO LEFT KEMPS ROAD, TURN RIGHT R103 CROSSING THE BRIDGE BECOMES LORNE STREET
STRAIGHT TILL HARDING STREET LEFT ALBERT STREET RIGHT PHILIP STREET THEN RIGHT INTO APPROVED TAXI RANK IN ESTCOURT
DROPPING/PICKING PASSENGERS.



LGKZNG43-2023-JAN

**REGION: ALL** 

	1 Tovilice of Rwazulu-Natal					
1)	Application Number: APP0149190	2)	Gazette Number: LGKZNG43-2023-JAN			
3)	Applicant: AN ZONDI ID NO. 5812225585085 Association: GREYTOWN TAXI ASSOCIATION	4)	Applicant Address: PO BOX 1522 GREYTOWN			
5)	Existing Licence Holder: NOT APPLICABLE ID NO. NOT APPLICABLE	6)	3250 Existing Licence Holder Address: NOT APPLICABLE			
7)	Type of application: NEW OPERATING LICENCE	8)	Operating Licence Number: LGKZN0203000500			
9)	Vehicle Type: MINIBUS TAXI	10)	1 X 9-16 (SEATED) + 0 (STANDING)			
11)	Region: UMGUNGUNDLOVU					
12.1	2202C72202EN10054514 - GREYTOWN TO ESTCOURT FROM APPROVED TAXI RANK IN GREYTOWN TO APPROVED TAXI RANK IN ESTCOURT DESCRIPTION: FROM TAXI RANK IN GREYTOWN, BELL STREET, TURN LEFT INTO DURBAN STREET, PROCEED ALONG, OFFLOADING AND LOADING PASSENGERS ALONG THE ROUTE, TURN RIGHT INTO R103 ROAD, PASS MOOI-RIVER, OFFLOADING AND LOADING ALONG TO R103, CONTINUE TO ESTCOURT, JOIN LORM STREET, TURN RIGHT TO DRUMMON STREET, TURN RIGHT TO CONNOR STREET, TURN LEFT INTO ALEXANDRA STREET, INTO RANK, OFFLOADING AND LOADING PASSENGERS, RETURN THE SAME ROUTE TO GREYTOWN, SARGEANT STREET TAXI RANK.					
12.2	2202C722068T10054519 - GREYTOWN TO PIETERMARITZBURG APPROVED TAXI RANK IN GREYTOWN TO APPROVED TAXI RANK IN PIETERMARITZBURG.  DESCRIPTION: PROCEED ALONG SARGEANT STREET, TURN LEFT TO SHEPSTONE STRET, PROCEED ALONG THE ROUTE TO JOIN R33, PASS SEVEN OAKS, LOADING AND OFFLOADING PASSENGERS ONLY, CONTINUE TO MPOLWENI, OFFLOADING ONLY, CONTINUE ALONG THE R33 TO PIETERMARITZBURG, JOIN CHURCH STREET TO MARKET SQUARE, OFFLOADING PASSENGERS, RETURN TO MASUKWANA TAXI RANK, DORPSPRUIT K.P. C0033, LOADING OF PASSENGERS, RETURN ALONG THE SAME ROUTE, OFFLOADING PASSENGERS TO GREYTOWN, SARGEANT STREET TAXI RANK.					
12.3	2202C72202C700054521 - APPROVED TAXI RANK IN GREYTOWN TO APPROVED TAXI RANK IN DALTON  DESCRIPTION: FROM TAXI RANK IN GREYTOWN, PROCEED ALONG SARGEANT STREET, TURN LEFT INTO SHEPSTONE STREET, PROCEED ALONG THE ROUTE, JOIN R33, PASS SEVEN OAKS, ALONG R33, TURN LEFT INTO DALTON 63, JOIN R614, TURN RIGHT TO R614 TO DALTON TAXI RANK, OFFLOADING AND LOADING PASSENGERS, RETURN TO R614 TO NEW HANOVER, OFFLOADING PASSENGERS ONLY, RETURN TO R33 TO GREYTOWN, SARGEANT STREET TAXI RANK.					
12.4	2202C72207KA00054525 - GREYTOWN TO KRANSKOP  FROM TAXI RANK IN GREYTOWN, BELL STREET, TURN RIGHT INTO DURBAN STREET, PROCEED ALONG TO R74, PASS AHRENS, OFFLOADING AND LOADING PASSENGERS, CONTINUE ALONG WITH R74, TURN LEFT AGAIN TO KRANSKOP TAXI RANK, OFFLOADING AND LOADING PASSENGERS, RETURN WITH THE SAME ROUTE TO SERGEANT STREET TAXI RANK					
12.5	2202C722027Q10054527 - GREYTOWN TO STANGER  FROM TAXI RANK IN GREYTOWN, BELL STREET, TURN RIGHT INTO DURBAN STREET, PROCEED ALONG TO R74, DIRECT TO STANGER, OFFLOADING AND LOADING PASSENGERS IN STANGER TAXI RANK, RETURN TO GREYTOWN TAXI RANK, WITH SAME ROUTE					
12.6	2202C72202C700054529 - GREYTOWN TO MATIMATOLO FROM TAXI RANK IN GREYTOWN, BELL STREET, TURN RIGHT TO DURBAN STREET, ALONG TO R74 ALONG TO TURN RIGHT D518, JOIN AND TURN RIGHT D518 TO MATIMATOLO, OFFLOADING AND LOADING PASSENGERS AND RETURN TO GREYTOWN, SARGEANT STREET TAXI RANK WITH SAME ROUTE.					
12.7	21006S21004R10054506 - GREYTOWN TO DURBAN  FROM TAXI RANK IN GREYTOWN, PROCEED ALONG R33, TURN LEFT M20 PIETERMARITZBURG, TURN LEFT TO M13A TO PINETOWN, JOIN CITY M.31, JUMP THE ROBOT, OFFLOADING PASSENGERS, CONTINUE, TURN RIGHT TO LEOPOLD STREET, TURN LEFT M.13, JOIN N3, PROCEED ALONG TO ALICE RANK NO.22, OFFLOADING AND LOADING PASSENGERS, TURN RIGHT ALICE STREET, TURN RIGHT AGAIN TO JOIN N3 TO GREYTOWN, SERGEANT STREET RANK.					
12.8	2202C72202C700054536 - GREYTOWN TO PHAZIWE FROM TAXI RANK IN GREYTOWN, PROCEED ALONG SERGEANT STREET, TURN LEFT TO SHEPSTONE STREET, ALONG THE ROUTE, TO JOIN R33, ALONG TRAVELING TO R33 AND TURN RIGHT TO PHAZIWE WITH R33, OFFLOADING AND LOADING, RETURN TO SERGEANT STREET TAXI RANK TO GREYTOWN WITH SAME ROUTE					



LGKZNG43-2023-JAN

**REGION: ALL** 

Application Number: APP0149192

Applicant: TP MAPHUMULO 3)

ID NO. 8507010671085

Association: ISIPINGO-DURBAN TAXI ASSOCIATION

Existing Licence Holder: AM MAPHUMULO 5)

ID NO. 8103140507082

2) Gazette Number: LGKZNG43-2023-JAN

4) Applicant Address:

106 COURTTOWN CRESCENT AVOCA HILLS DURBAN 4051

**Existing Licence Holder Address:** 6) 106 COURTOWN CRESCENT

AVOCA HILLS DURBAN KWA-ZULU NATAL

Operating Licence Number: LGKZN1103001223 8)

1 X 15 (SEATED) + 0 (STANDING) 10)

Type of application: NORMAL TRANSFER 7)

9) Vehicle Type: MINIBUS Region: NINGIZMU 1 11)

12.1

2209WC21004R00049472 - ISIPINGO TO DURBAN
FROM ISIPINGO TAXI RANK ON ALEXANDER AVENUE, TURN RIGHT INTO ALEXANDER AVENUE TURN LEFT INTO THOMAS LANE. RIGHT INTO CHURCH
LANE, LEFT INTO OLD MAIN ROAD, RIGHT INTO PROSPECTION ROAD (R102). LEFT INTO M2, LEFT INTO M3, LEFT INTO M00RE ROAD, RIGHT INTO
SYDNEY ROAD, INTO WARWICK AVENUE, RIGHT WEST STREET, TO THEATRE LANE TAXI RANK (2) OR PROCEED ALONG WEST STREET, LEFT INTO
FIELD STREET, RIGHT INTO COMMERCIAL ROAD. LEFT INTO ALIWAL STREET, LEFT INTO ORDINANCE ROAD, STRAIGHT INTO LEOPOLD STREET,
PROCEED TO MARKET ROAD: RANK 49 OFFLOAD.1.1. RETURN ROUTEDURBAN TO ISIPINGO FROM RANK 49 ON MARKET ROAD PROCEED ON
MARKET ROAD, PROCEED TO JOIN M4, LEFT N2, RIGHT INTO PROSPECTON ROAD (R102), LEFT INTO OLD MAIN ROAD, RIGHT INTO ALEXANDRA

ALTERNATE: FROM ISIPINGO TAXI RANK, ALEXANDRA AVENUE PROCEED AS PER ROUTE ONE TO TAXI RANK ON PROSPECTON ROAD OUTSIDE TOYOTA MAIN GATE, PROCEED ON PROSPECTON ROAD, LEFT INTO JOYNER ROAD, LEFT INTO THE EAST AVENUE ROAD. RIGHT INTO REFINERY DRIVE, RIGHT INTO THE EAST AVENUE, RIGHT INTO DRIVE, TURN AROUND AT SAPREF REFINERY GATES, AND PROCEED ON REFINERY DRIVE, RIGHT INTO THE EAST AVENUE, RIGHT INTO PROSPECTON ROAD, RIGHT INTO N2- AND PROCEED TO RANK 49 AS PER ROUTE 1 AND RETURN ALONG THE SAME ROUTE TO ISIPINGO TAXI

RETURN ROUTE DURBAN TO ISIPINGO: FROM TAXI RANK ON THEATRE LANE, LEFT INTO WEST STREET, LEFT INTO FIELD STREET, LEFT INTO LEOPOLD STREET, LEFT INTO MARKET ROAD, JOIN M4, AND PROCEED AS PER 1.1 TO ISIPINGO TAXI RANK.



LGKZNG43-2023-JAN

**REGION: ALL** 

Gazette Number: LGKZNG43-2023-JAN

**Existing Licence Holder Address:** 

Application Number: APP0149193 1)

3) Applicant: PM MNGADI ID NO. 6205025652081

Association: ESTCOURT DISTRICT TAXI ASSOCIATION

Existing Licence Holder: NOT APPLICABLE 5)

**ID NO.** NOT APPLICABLE

2)

4)

6)

8) **Operating Licence Number: NOTAVAILABLE** 1 X 15 (SEATED) + 0 (STANDING) 10)

Applicant Address: O BOX 1898

NOT APPLICABLE

**ESTCOURT** 

Type of application: NEW OPERATING LICENCE 7)

Vehicle Type: MINIBUS 9) Region: UTHUKELA

11) 12.1 2202EK2202EN00050211 - WEMBEZI TO ESCOURT

> FROM APPROVED TAXI RANK IN WEMBEZI TO APPROVED TAXI RANK IN ESCOURT AND WEMBEZI RANK, INTO LONGHOMES, MAHHASHINI, KHWEZI, V. Q. DEPO, FIVE ROOM, NKWEZELA, TURN LEFT TO LOCKSLOY, NEWLANDS, LOADING AND OFFLOADING AND TURN INTO C SECTION LOADING AND OFFLOADING TURN RIGHT INTO P29 NTABAMHLOPHE ROAD INTO MARTIN ROAD, HELLET ROAD, CONNOR STREET AND TURN LEFT INTO ALEXANDRA STREET INTO TAXI RANK, OFFLOADING AND LOADING AND RETURN ALONG THE FORWARD ROUTE IN REVERSE.

ALTERNATIVE ROUTE

FROM P29 NTABAMHLOPHE ROAD, INTO HARRY MILLER ROAD, SUBWAY ROAD, ALBERT STREET, PHILLIP STREET, AND TURN RIGHT INTO ALEXANDRA STREET INTO TAXI RANK. OFFLOADING, LOADING AND RETURN THE FORWARD ROUTE IN REVERSE.

SETTING DOWN AND PICKING UP PASSENGERS:

1. BACON FACTORY ROAD R103 INTO CONNOR STREET INTO ALEXANDRA STREET INTO TAXI RANK.

2. NARROWTEX INTO LOSKOP ROAD.
3. MASONITE INTO BROOMCLIFFE ROAD.
4. MASONITE INTO BANK ROAD.

5. MOSAIC INTO BANK ROAD.

2202EN2202DR10050199 - HLATHIKHULU TO MOOI RIVER 12.2

> FROM HLATHIKHULU TAXI RANK, INTO P169, PROCEED TO P1-7, INTO K. P. X. 0088 MOOI RIVER TAXI RANK AND RETURN ALONG THE FORWARD ROUTE IN REVERSE.

12.3 2202EN2202EN00050177 - CHARTER: FROM ESTCOURT TAXI RANK TO POINT WITHIN THE PROVINCE KZN ONLY. NO PICKING OR SETTING DOWN OF PASSENGERS EN ROUTE.

12.4

2202EN2202EN00050181 - CORNFIELDS TO ESCOURT FROM APPROVED TAXI RANK IN CORNFIELDS ALONG D489 LEFT INTO R74, LEFT INTO R103, INTO LORNE STREET, INTO HARDING STREET, INTO ALEXANDRA STREET TO APPROVED TAXI RANK IN ALEXANDRA STREET AND RETURN ALONG THE FORWARD ROUTE IN REVERSE (SUBJECT TO RESTRICTION NUMBER 5, PICKING UP AND SETTING DOWN ENROUTE).

ALTERNATIVE ROUTE

FROM APPROVED TAXI RANK IN FRERE, TURN RIGHT INTO R103, INTO LORNE STREET, INTO HARDING STREET, TURN INTO ALEXANDRA STREET INTO APPROVED TAXI RANK IN ALEXANDRA STREET AND RETURN ALONG FORWARD ROUTE IN REVERSE.
SETTING DOWN AND PICKING UP PASSENGERS.

1. BACON FACTORY ROAD R103 INTO CONNOR STREET INTO ALEXANDRA STREET INTO TAXI RANK. 2. NARROWTEX INTO LOSKOP ROAD.

3. MASONITE INTO BROOMCLIFFE ROAD. MASONITE INTO BANK ROAD.

5. MOSAIC INTO BANK ROAD.

12.5

2202EN2002EN20050182 - DUTCH GOODHOME - ESTCOURT
FROM APPROVED TAXI RANK IN D1246, DUTCH GOODHOME TURN RIGHT TO P29 LOADING TOWARDS ESCOURT PASS UMTSHEZI HIGH SCHOOL,
PROCEED ALONG P29 OFFLOADING, PASS SHAYAMOYA, NEWLANDS, LOCKSLOY, WEMBEZI TOWNSHIP ALONG P29 INTO MARTIN ROAD, HELLET
ROAD, RICHMOND ROAD, CONNOR STREET, TURN LEFT TO ALEXANDRA STREET INTO TAXI RANK OFFLOAD AND LOAD AND RETURN ALONG FORWARD ROUTE IN REVERSE.

ALTERNATIVE ROUTE

FROM P29 INTO HARRY MILLER ROAD, ALBERT STREET, INTO PHILLIP STREET AND ALONG ALEXANDRA STREET, INTO TAXI RANK.

2202EN2202EN00050183 - ESTCOURT TO MABHALONINI 12.6

FROM APPROVED TAXI RANK IN MABHALONINI, INTO AND ALONG R103, INTO DRUMMOND ROAD, LEFT INTO ALBERT STREET, RIGHT INTO PHILLIP STREET, INTO ALEXANDRA STREET, INTO ALEXANDRA STREET TAXI RANK AND RETURN ALONG THE FORWARD ROUTE IN REVERSE.

2202EN2202EN00050184 - ESIGODLWENI TO ESTCOURT 12.7

FROM APPROVED TAXI RANK IN ESIGODLWENI, INTO R17, INTO AND ALONG R103, INTO LORNE STREET, INTO HARDING STREET, INTO ALEXANDRA STREET, INTO ALEXANDRA TAXI RANK AND RETURN ALONG FORWARD ROUTE IN REVERSE.



LGKZNG43-2023-JAN

**REGION: ALL** 

#### 12.8 2202EN2202EN00050198 - HLATHIKHULU TO ESCOURT

FROM APPROVED TAXI RANK IN HLATHIKHULU INTO C1326, INTO P391, ALONG D1240, PROCEED ALONG P28-9 VIA NHLALAKAHLE NTABAMHLOPHE POLICE STATION, TURN TO P29 LOADING ALONG THE ROUTE UP DUTCH GOODHOME, OFFLOADING ONLY ALONG P29 INTO MARTIN ROAD, HELLET ROAD, RICHMOND ROAD, CONNOR STREET, TURN LET INTO ALEXANDRA STREET INTO TAXI RANK ESCOURT AND RETURN ALONG FORWARD ROUTE IN REVERSE.

SROM APPROVED TAXI RANK IN HLATHIKHULU P170, INTO R103, INTO DRUMMOND ROAD, INTO ALBERT STREET INTO HARDING STREET, INTO ALEXANDRA STREET RANK ESCOURT, DIRECT AND RETURN

ONION TROM APPROVED TAXI RANK IN HLATHIKHULU P171 INTO R103, INTO P29, HARRY MILLER ROAD, SUBWAY ROAD, ALBERT STREET, PHILLIP STREET, ALONG ALEXANDRA STREET INTO TAXI RANK ESCOURT AND RETURN.

FROM APPROVED TAXI RANK IN HLATHIKHULU INTO P28 JOIN P379, PASSING KWADLAMINI, KWANDABA, JOIN P29, PROCEED TO HARRY MILLER ROAD, SUBWAY ROAD, INTO ALBERT STREET, PHILLIP STREET, ALEXANDRA STREET, INTO TAXI RANK ESCOURT. OFFLOADING, LOADING AND RETURN.

SETTING DOWN AND PICKING UP PASSENGERS:

- 1. BACON FACTORY ROAD R103 INTO CONNOR STREET INTO ALEXANDRA STREET INTO TAXI RANK.
- 2. NARROWTEX INTO LOSKOP ROAD; 3. MASONITE INTO BROOMCLIFFE ROAD; 4. MASONITE INTO BANK ROAD; AND
- MOSAIC INTO BANK ROAD.

#### 12.9 2202EN2202EN00050201 - ESCOURT HOSTEL TO ESCOURT

FROM ESCOURT TAXI RANK INTO ALEXANDRA STREET, RIGHT INTO HARDING STREET, LEFT INTO ALBERT STREET, INTO EXTENSION ROAD, INTO DRUMMOND ROAD, LEFT INTO LORNE STREET, INTO R103, LEFT INTO KEMPS ROAD AND PROCEED TO THE HOSTEL TAXI RANK AND RETURN ALONG THE FORWARD ROUTE IN REVERSE

### 12.10

2202EN2202EN00050203 - ESTCOURT TO KWA-DLAMINI FROM APPROVED TAXI RANK IN KWA-DLAMINI INTO P379 LOADING AND OFFLOADING INTO EMTSHEZI HIGH SCHOOL AND TURN RIGHT INTO P29 NTABAMHLOPHE ROAD, OFFLOADING ONLY, PASS SHAYAMOYA, NEWLANDS, LOCKSLOY AND WEMBEZI, INTO MARTIN ROAD, HELLET ROAD, RICHMOND ROAD, CONNOR STREET, TURN LEFT INTO ALEXANDRA STREET INTO TAXI RANK AND RETURN THE FORWARD ROUTE IN REVERSE.

FROM P29 INTO HARRY MILLER ROAD, SUBWAY ROAD, ALBERT STREET, PHILLIP STREET, ALONG ALEXANDRA STREET INTO TAXI RANK OFFLOADING, LOADING AND RETURN.

FROM P29 INTO HARRY MILLER ROAD, SUBWAY ROAD, ALBERT STREET, PHILLIP STREET, ALONG ALEXANDRA STREET INTO TAXI RANK OFFLOADING, LOADING AND RETURN.

### 2202EN2202EN00050204 - MHUBHENLTO ESTCOURT 12.11

2202EN2202EN00050204 - MHUBHENI TO ESTCOURT
FROM MHUBHENI TAXI RANK INTO D1381 LOADING AND OFFLOADING ALONG THE WAY. PASS GREYSTONE, HILTON FARM, WEMBEZI OFFLOADING
AND TURN RIGHT INTO P29 NTABAMHLOPHE ROAD, OFFLOADING, INTO MARTIN ROAD, HELLET ROAD, RICHMOND ROAD, CONNOR STREET, AND
TURN LEFT INTO ALEXANDRA STREET INTO TAXI RANK AND RETURN ALONG THE FORWARD ROUTE IN REVERSE.
FROM MHUBHENI ALONG P17, DALTON, LOADING AND OFFLOADING ALONG THE WAY, PASS GREYSTONE, BLUE HAZE, INTO P29 NTABAMHLOPHE

ROAD, INTO MARTIN ROAD, HELLET ROAD, CONNOR STREET, AND TURN LEFT INTO ALEXANDRA STREET, INTO TAXI RANK, OFFLOADING, LOADING AND RETURN

FROM P29 INTO HARRY MILLER ROAD, RIGHT INTO SUBWAY ROAD, RIGHT INTO ALBERT STREET, LEFT INTO PHILLIP STREET, INTO ALEXANDRA STREET, INTO THE TAXI RANK AND RETURN.

FROM P29. INTO HARY MILLER ROAD, INTO SUBWAY ROAD,INTO ALBERT STREET INTO PHILLIPS STREET INTO ALEXANDRA STREET INTO TAXI RANK AND RETURN

### 12.12 2202EN2202EN00050205 - MDWEBU TO ESCOURT

FROM APPROVED TAXI RANK IN NDWEBU INTO AND ALONG D1382, LEFT INTO P29, PASS EMTSHEZI HIGH SCHOOL, SHAYAMOYA, NEWLANDS, LOCHSLOY, WEMBEZI, INTO MARTIN ROAD, HELLET ROAD, RICHMOND ROAD, CONNOR STREET, LEFT INTO ALEXANDRA STREET, INTO TAXI RANK AND RETURN ALONG THE FORWARD IN REVERSE

### 12.13 2202EN2202EN00050206 - PHAPHAKHULU TO ESCOURT

FROM APPROVED TAXI RANK IN PHAPHAKHULU INTO SAGITTARIUS AVENUE. PHAPHAKHULUINTO R74. WEENEN ROAD AND LEET TO ESIGODI WENI LOADING AND OFFLOADING AND TURN RIGHT INTO R74, INTO R103, INTO LORNE STREET, INTO HARDING STREET AND TURN RIGHT INTO ALEXANDRA STREET INTO THE TAXI RANK, OFFLOADING, LOADING AND RETURN ALONG THE FORWARD ROUTE IN REVERSE.

### 12.14 2202EN2202EN00050207 - SHAYAMOYA TO ESCOURT

FROM APPROVED TAXI RANK IN KWA-XABA STORE, INTO BOSHI, INTO SHAYAMOYA A, INTO SHAYAMOYA B, RIGHT INTO P29, NTABAMHLOPHE ROAD, LOADING AND OFFLOADING, PASS SHAYAMOYA, NEWLANDS, LOCHSLOY, WEMBEZI, OFFLOADING ONLY, INTO MELLET ROAD, RICHMOND ROAD, CONNOR STREET, INTO ALEXANDRA STREET INTO THE TAXI RANK. OFFLOADING, LOADING AND RETURN ALONG THE FORWARD ROUTE IN REVERSE.

## ALTERNATIVE ROUTE

FROM P29 INTO HARRY MILLER ROAD, SUBWAY ROAD, ALBERT STREET, ALONG ALEXANDRA STREET INTO THE TAXI RANK AND RETURN ALONG THE FORWARD ROUTE IN REVERSE.

## SETTING DOWN AND PICKING UP PASSENGERS:

1.BACON FACTORY ROAD R103 INTO CONNOR STREET INTO ALEXANDRA

STREET INTO TAXI RANK.

2.NARROWTEX INTO LOSKOP ROAD.

3.MASONITE INTO BROOMCLIFFE ROAD.

4 MASONITE INTO BANK BOAD

5.MOSAIC INTO BANK ROAD



LGKZNG43-2023-JAN

**REGION: ALL** 

12.15

2202EN2202EN00050208 - ESTCOURT TO ESTCOURT
FROM APPROVED TAXI RANK IN MVUNDLWENI KWANDABA, MHLUNGWINI SCHOOL, A 1416, LOADING AND OFFLOADING INTO EMTSHEZI HIGH
SCHOOL, INTO P29, NTABAMHLOPHE ROAD, OFFLOADING ONLY PASS SHAYAMOYA, NEWLANDS, LOCKSLOY, WEMBEZI INTO A MARTIN ROAD, HELLET ROAD, RICHMOND ROAD, CONNOR STREET AND TURN LEFT INTO ALEXANDRA STREET INTO THE TAXI RANK, OFFLOADING AND LOADING AND RETURN ALONG THE FORWARD ROUTE IN REVERSE.

ROM P29 INTO HARRY MILLER ROAD, SUBWAY ROAD, ALBERT STREET ALONG ALEXANDRA STREET, INTO THE TAXI RANK, OFFLOADING, LOADING AND RETURN.

2202EN2202EN00050210 - SOBABILI TO ESCOURT

FROM APPROVED TAXI RANK IN SOBABILI, INTO AND ALONG D1241, LEFT INTO P29 NTABAMHLOPHE ROAD LOADING AND OFFLOADING. PASS EMTSHEZI HIGH SCHOOL, SHAYAMOYA, NEWLANDS, LOCHSLOY, WEMBEZI INTO MARTIN ROAD, HELLET ROAD, RICHMOND ROAD, CONNOR STREET, TURN LEFT INTO ALEXANDRA STREET INTO THE TAXI RANK AND RETURN ALONG THE FORWARD ROUTE IN REVERSE.

ALTRERANTIVE ROUTE

FROM P29 INTO HARRY MILLER ROAD, SUBWAY ROAD, ALBERT STREET, PHILLIP STREET ALONG ALEXANDRA STREET INTO THE TAXI RANK AND RETURN.

SETTING DOWN AND PICKING UP PASSENGERS:

1.BACON FACTORY ROAD R103 INTO CONNOR STREET INTO ALEXANDRA

STREET INTO TAXI RANK.

2.NARROWTEX INTO LOSKOP ROAD.

3.MASONITE INTO BROOMCLIFFE ROAD.

4.MASONITE INTO BANK ROAD 5.MOSAIC INTO BANK ROAD.

12.17

2202EN2203BL10050215 - ESTCOURT TO ZWELISHA:
FROM APPROVED TAXI RANK IN ZWELITSHA LOCATION AND TURN LEFT INTO P29 NTABAMHLOPHE ROAD LOADING AND OFFLOADING ALONG THE
WAY. UP TO WEMBEZI, PROCEED ALONG P29, INTO MARTIN ROAD, HELLET ROAD, RICHMOND ROAD, CONNOR STREET ,TURN INTO ALEXANDRA STREET INTO TAXI RANK AND RETURN ALONG THE FORWARD ROUTE IN REVERSE.

12.18

KZPRERC2796246 - ESTCOURT TO KHWEZI
FROM APPROVED TAXI RANK IN ESTCOURT WITH PASSENGERS TURN RIGHT INTO ALEXANDRA STREET CROSSING ROBOTS TURN RIGHT PATERSON
STREET, LEFT INTO ALBERT STREET DROP/PICK ALONG LEFT LORNE STREET CROSSING THE BRIDGE DROP/PICK PROCEED, TURN LEFT KEMPS
ROAD, PROCEED STRAIGHT THEN RIGHT UNNAMED ROAD TO KHWEZI DROPPING OFF PASSENGERS AND PICKING UP PASSENGERS ALONG ROAD IN
REVERSE ROUTES TO ESTCOURT TAXI RANK.
ALTERNATIVE BACKWARD ROUTE:
FROM KHWEZI UNNMAED ROADS WITH PASSENGERS INTO LEFT KEMPS ROAD, TURN RIGHT R103 CROSSING THE BRIDGE BECOMES LORNE STREET
STRAIGHT TILL HARDING STREET LEFT ALBERT STREET RIGHT PHILIP STREET THEN RIGHT INTO APPROVED TAXI RANK IN ESTCOURT
DROPPING/PICKING PASSENGERS.



LGKZNG43-2023-JAN

**REGION: ALL** 

Application Number: APP0149197 1)

3) Applicant: HB MABASO ID NO. 6609235727080

Association: ESTCOURT DISTRICT TAXI ASSOCIATION

Existing Licence Holder: NOT APPLICABLE 5) **ID NO.** NOT APPLICABLE

Type of application: NEW OPERATING LICENCE 7)

Vehicle Type: MINIBUS 9) Region: UTHUKELA 11)

Gazette Number: LGKZNG43-2023-JAN 2)

4) Applicant Address: O BOX 50055 **ESTCOURT** 

**Existing Licence Holder Address:** 6)

NOT APPLICABLE

8) **Operating Licence Number: NOTAVAILABLE** 

1 X 15 (SEATED) + 0 (STANDING) 10)

12.1 2202EK2202EN00050211 - WEMBEZI TO ESCOURT

> FROM APPROVED TAXI RANK IN WEMBEZI TO APPROVED TAXI RANK IN ESCOURT AND WEMBEZI RANK, INTO LONGHOMES, MAHHASHINI, KHWEZI, V. Q. DEPO, FIVE ROOM, NKWEZELA, TURN LEFT TO LOCKSLOY, NEWLANDS, LOADING AND OFFLOADING AND TURN INTO C SECTION LOADING AND OFFLOADING TURN RIGHT INTO P29 NTABAMHLOPHE ROAD INTO MARTIN ROAD, HELLET ROAD, CONNOR STREET AND TURN LEFT INTO ALEXANDRA STREET INTO TAXI RANK, OFFLOADING AND LOADING AND RETURN ALONG THE FORWARD ROUTE IN REVERSE.

ALTERNATIVE ROUTE

FROM P29 NTABAMHLOPHE ROAD, INTO HARRY MILLER ROAD, SUBWAY ROAD, ALBERT STREET, PHILLIP STREET, AND TURN RIGHT INTO ALEXANDRA STREET INTO TAXI RANK. OFFLOADING, LOADING AND RETURN THE FORWARD ROUTE IN REVERSE.

SETTING DOWN AND PICKING UP PASSENGERS:

1. BACON FACTORY ROAD R103 INTO CONNOR STREET INTO ALEXANDRA STREET INTO TAXI RANK.

- 2. NARROWTEX INTO LOSKOP ROAD.
  3. MASONITE INTO BROOMCLIFFE ROAD.
  4. MASONITE INTO BANK ROAD.

- 5. MOSAIC INTO BANK ROAD.

2202EN2202DR10050199 - HLATHIKHULU TO MOOI RIVER 12.2

> FROM HLATHIKHULU TAXI RANK, INTO P169, PROCEED TO P1-7, INTO K. P. X. 0088 MOOI RIVER TAXI RANK AND RETURN ALONG THE FORWARD ROUTE IN REVERSE.

12.3 2202EN2202EN00050177 - CHARTER: FROM ESTCOURT TAXI RANK TO POINT WITHIN THE PROVINCE KZN ONLY. NO PICKING OR SETTING DOWN OF PASSENGERS EN ROUTE.

12.4

2202EN2202EN00050181 - CORNFIELDS TO ESCOURT FROM APPROVED TAXI RANK IN CORNFIELDS ALONG D489 LEFT INTO R74, LEFT INTO R103, INTO LORNE STREET, INTO HARDING STREET, INTO ALEXANDRA STREET TO APPROVED TAXI RANK IN ALEXANDRA STREET AND RETURN ALONG THE FORWARD ROUTE IN REVERSE (SUBJECT TO RESTRICTION NUMBER 5, PICKING UP AND SETTING DOWN ENROUTE).

ALTERNATIVE ROUTE

FROM APPROVED TAXI RANK IN FRERE, TURN RIGHT INTO R103, INTO LORNE STREET, INTO HARDING STREET, TURN INTO ALEXANDRA STREET INTO APPROVED TAXI RANK IN ALEXANDRA STREET AND RETURN ALONG FORWARD ROUTE IN REVERSE.
SETTING DOWN AND PICKING UP PASSENGERS.

- 1. BACON FACTORY ROAD R103 INTO CONNOR STREET INTO ALEXANDRA STREET INTO TAXI RANK. 2. NARROWTEX INTO LOSKOP ROAD.
- 3. MASONITE INTO BROOMCLIFFE ROAD. MASONITE INTO BANK ROAD.
- 5. MOSAIC INTO BANK ROAD.

12.5

2202EN2002EN20050182 - DUTCH GOODHOME - ESTCOURT
FROM APPROVED TAXI RANK IN D1246, DUTCH GOODHOME TURN RIGHT TO P29 LOADING TOWARDS ESCOURT PASS UMTSHEZI HIGH SCHOOL,
PROCEED ALONG P29 OFFLOADING, PASS SHAYAMOYA, NEWLANDS, LOCKSLOY, WEMBEZI TOWNSHIP ALONG P29 INTO MARTIN ROAD, HELLET
ROAD, RICHMOND ROAD, CONNOR STREET, TURN LEFT TO ALEXANDRA STREET INTO TAXI RANK OFFLOAD AND LOAD AND RETURN ALONG FORWARD ROUTE IN REVERSE.

ALTERNATIVE ROUTE

FROM P29 INTO HARRY MILLER ROAD, ALBERT STREET, INTO PHILLIP STREET AND ALONG ALEXANDRA STREET, INTO TAXI RANK.

2202EN2202EN00050183 - ESTCOURT TO MABHALONINI 12.6

FROM APPROVED TAXI RANK IN MABHALONINI, INTO AND ALONG R103, INTO DRUMMOND ROAD, LEFT INTO ALBERT STREET, RIGHT INTO PHILLIP STREET, INTO ALEXANDRA STREET, INTO ALEXANDRA STREET TAXI RANK AND RETURN ALONG THE FORWARD ROUTE IN REVERSE.

2202EN2202EN00050184 - ESIGODLWENI TO ESTCOURT 12.7

FROM APPROVED TAXI RANK IN ESIGODLWENI, INTO R17, INTO AND ALONG R103, INTO LORNE STREET, INTO HARDING STREET, INTO ALEXANDRA STREET, INTO ALEXANDRA TAXI RANK AND RETURN ALONG FORWARD ROUTE IN REVERSE.



LGKZNG43-2023-JAN

**REGION: ALL** 

#### 12.8 2202EN2202EN00050198 - HLATHIKHULU TO ESCOURT

FROM APPROVED TAXI RANK IN HLATHIKHULU INTO C1326, INTO P391, ALONG D1240, PROCEED ALONG P28-9 VIA NHLALAKAHLE NTABAMHLOPHE POLICE STATION, TURN TO P29 LOADING ALONG THE ROUTE UP DUTCH GOODHOME, OFFLOADING ONLY ALONG P29 INTO MARTIN ROAD, HELLET ROAD, RICHMOND ROAD, CONNOR STREET, TURN LET INTO ALEXANDRA STREET INTO TAXI RANK ESCOURT AND RETURN ALONG FORWARD ROUTE IN REVERSE.

SROM APPROVED TAXI RANK IN HLATHIKHULU P170, INTO R103, INTO DRUMMOND ROAD, INTO ALBERT STREET INTO HARDING STREET, INTO ALEXANDRA STREET RANK ESCOURT, DIRECT AND RETURN

ONION TROM APPROVED TAXI RANK IN HLATHIKHULU P171 INTO R103, INTO P29, HARRY MILLER ROAD, SUBWAY ROAD, ALBERT STREET, PHILLIP STREET, ALONG ALEXANDRA STREET INTO TAXI RANK ESCOURT AND RETURN.

FROM APPROVED TAXI RANK IN HLATHIKHULU INTO P28 JOIN P379, PASSING KWADLAMINI, KWANDABA, JOIN P29, PROCEED TO HARRY MILLER ROAD, SUBWAY ROAD, INTO ALBERT STREET, PHILLIP STREET, ALEXANDRA STREET, INTO TAXI RANK ESCOURT. OFFLOADING, LOADING AND RETURN.

### SETTING DOWN AND PICKING UP PASSENGERS:

- 1. BACON FACTORY ROAD R103 INTO CONNOR STREET INTO ALEXANDRA STREET INTO TAXI RANK.
- 2. NARROWTEX INTO LOSKOP ROAD; 3. MASONITE INTO BROOMCLIFFE ROAD; 4. MASONITE INTO BANK ROAD; AND
- MOSAIC INTO BANK ROAD.

#### 2202EN2202EN00050201 - ESCOURT HOSTEL TO ESCOURT 12.9

FROM ESCOURT TAXI RANK INTO ALEXANDRA STREET, RIGHT INTO HARDING STREET, LEFT INTO ALBERT STREET, INTO EXTENSION ROAD, INTO DRUMMOND ROAD, LEFT INTO LORNE STREET, INTO R103, LEFT INTO KEMPS ROAD AND PROCEED TO THE HOSTEL TAXI RANK AND RETURN ALONG THE FORWARD ROUTE IN REVERSE

### 12.10

2202EN2202EN00050203 - ESTCOURT TO KWA-DLAMINI FROM APPROVED TAXI RANK IN KWA-DLAMINI INTO P379 LOADING AND OFFLOADING INTO EMTSHEZI HIGH SCHOOL AND TURN RIGHT INTO P29 NTABAMHLOPHE ROAD, OFFLOADING ONLY, PASS SHAYAMOYA, NEWLANDS, LOCKSLOY AND WEMBEZI, INTO MARTIN ROAD, HELLET ROAD, RICHMOND ROAD, CONNOR STREET, TURN LEFT INTO ALEXANDRA STREET INTO TAXI RANK AND RETURN THE FORWARD ROUTE IN REVERSE.

FROM P29 INTO HARRY MILLER ROAD, SUBWAY ROAD, ALBERT STREET, PHILLIP STREET, ALONG ALEXANDRA STREET INTO TAXI RANK OFFLOADING, LOADING AND RETURN.

FROM P29 INTO HARRY MILLER ROAD, SUBWAY ROAD, ALBERT STREET, PHILLIP STREET, ALONG ALEXANDRA STREET INTO TAXI RANK OFFLOADING, LOADING AND RETURN.

### 2202EN2202EN00050204 - MHUBHENLTO ESTCOURT 12.11

2202EN2202EN00050204 - MHUBHENI TO ESTCOURT
FROM MHUBHENI TAXI RANK INTO D1381 LOADING AND OFFLOADING ALONG THE WAY. PASS GREYSTONE, HILTON FARM, WEMBEZI OFFLOADING
AND TURN RIGHT INTO P29 NTABAMHLOPHE ROAD, OFFLOADING, INTO MARTIN ROAD, HELLET ROAD, RICHMOND ROAD, CONNOR STREET, AND
TURN LEFT INTO ALEXANDRA STREET INTO TAXI RANK AND RETURN ALONG THE FORWARD ROUTE IN REVERSE.
FROM MHUBHENI ALONG P17, DALTON, LOADING AND OFFLOADING ALONG THE WAY, PASS GREYSTONE, BLUE HAZE, INTO P29 NTABAMHLOPHE

ROAD, INTO MARTIN ROAD, HELLET ROAD, CONNOR STREET, AND TURN LEFT INTO ALEXANDRA STREET, INTO TAXI RANK, OFFLOADING, LOADING AND RETURN

FROM P29 INTO HARRY MILLER ROAD, RIGHT INTO SUBWAY ROAD, RIGHT INTO ALBERT STREET, LEFT INTO PHILLIP STREET, INTO ALEXANDRA STREET, INTO THE TAXI RANK AND RETURN.

FROM P29. INTO HARY MILLER ROAD, INTO SUBWAY ROAD,INTO ALBERT STREET INTO PHILLIPS STREET INTO ALEXANDRA STREET INTO TAXI RANK AND RETURN

### 12.12 2202EN2202EN00050205 - MDWEBU TO ESCOURT

FROM APPROVED TAXI RANK IN NDWEBU INTO AND ALONG D1382, LEFT INTO P29, PASS EMTSHEZI HIGH SCHOOL, SHAYAMOYA, NEWLANDS, LOCHSLOY, WEMBEZI, INTO MARTIN ROAD, HELLET ROAD, RICHMOND ROAD, CONNOR STREET, LEFT INTO ALEXANDRA STREET, INTO TAXI RANK AND RETURN ALONG THE FORWARD IN REVERSE

### 12.13 2202EN2202EN00050206 - PHAPHAKHULU TO ESCOURT

FROM APPROVED TAXI RANK IN PHAPHAKHULU INTO SAGITTARIUS AVENUE. PHAPHAKHULUINTO R74. WEENEN ROAD AND LEET TO ESIGODI WENI LOADING AND OFFLOADING AND TURN RIGHT INTO R74, INTO R103, INTO LORNE STREET, INTO HARDING STREET AND TURN RIGHT INTO ALEXANDRA STREET INTO THE TAXI RANK, OFFLOADING, LOADING AND RETURN ALONG THE FORWARD ROUTE IN REVERSE.

### 12.14 2202EN2202EN00050207 - SHAYAMOYA TO ESCOURT

FROM APPROVED TAXI RANK IN KWA-XABA STORE, INTO BOSHI, INTO SHAYAMOYA A, INTO SHAYAMOYA B, RIGHT INTO P29, NTABAMHLOPHE ROAD, LOADING AND OFFLOADING, PASS SHAYAMOYA, NEWLANDS, LOCHSLOY, WEMBEZI, OFFLOADING ONLY, INTO MELLET ROAD, RICHMOND ROAD, CONNOR STREET, INTO ALEXANDRA STREET INTO THE TAXI RANK. OFFLOADING, LOADING AND RETURN ALONG THE FORWARD ROUTE IN REVERSE.

## ALTERNATIVE ROUTE

FROM P29 INTO HARRY MILLER ROAD, SUBWAY ROAD, ALBERT STREET, ALONG ALEXANDRA STREET INTO THE TAXI RANK AND RETURN ALONG THE FORWARD ROUTE IN REVERSE.

### SETTING DOWN AND PICKING UP PASSENGERS:

1.BACON FACTORY ROAD R103 INTO CONNOR STREET INTO ALEXANDRA

STREET INTO TAXI RANK.

2.NARROWTEX INTO LOSKOP ROAD.

3.MASONITE INTO BROOMCLIFFE ROAD.

4 MASONITE INTO BANK BOAD

5.MOSAIC INTO BANK ROAD



LGKZNG43-2023-JAN

**REGION: ALL** 

12.15

2202EN2202EN00050208 - ESTCOURT TO ESTCOURT
FROM APPROVED TAXI RANK IN MVUNDLWENI KWANDABA, MHLUNGWINI SCHOOL, A 1416, LOADING AND OFFLOADING INTO EMTSHEZI HIGH
SCHOOL, INTO P29, NTABAMHLOPHE ROAD, OFFLOADING ONLY PASS SHAYAMOYA, NEWLANDS, LOCKSLOY, WEMBEZ INTO A MARTIN ROAD. HELLET ROAD, RICHMOND ROAD, CONNOR STREET AND TURN LEFT INTO ALEXANDRA STREET INTO THE TAXI RANK, OFFLOADING AND LOADING AND RETURN ALONG THE FORWARD ROUTE IN REVERSE.

ROM P29 INTO HARRY MILLER ROAD, SUBWAY ROAD, ALBERT STREET ALONG ALEXANDRA STREET, INTO THE TAXI RANK, OFFLOADING, LOADING AND RETURN.

2202EN2202EN00050210 - SOBABILI TO ESCOURT

FROM APPROVED TAXI RANK IN SOBABILI, INTO AND ALONG D1241, LEFT INTO P29 NTABAMHLOPHE ROAD LOADING AND OFFLOADING. PASS EMTSHEZI HIGH SCHOOL, SHAYAMOYA, NEWLANDS, LOCHSLOY, WEMBEZI INTO MARTIN ROAD, HELLET ROAD, RICHMOND ROAD, CONNOR STREET, TURN LEFT INTO ALEXANDRA STREET INTO THE TAXI RANK AND RETURN ALONG THE FORWARD ROUTE IN REVERSE.

ALTRERANTIVE ROUTE

FROM P29 INTO HARRY MILLER ROAD, SUBWAY ROAD, ALBERT STREET, PHILLIP STREET ALONG ALEXANDRA STREET INTO THE TAXI RANK AND RETURN

SETTING DOWN AND PICKING UP PASSENGERS:

1.BACON FACTORY ROAD R103 INTO CONNOR STREET INTO ALEXANDRA

STREET INTO TAXI RANK.

2.NARROWTEX INTO LOSKOP ROAD.

3.MASONITE INTO BROOMCLIFFE ROAD.

4.MASONITE INTO BANK ROAD 5.MOSAIC INTO BANK ROAD.

12.17

2202EN2203BL10050215 - ESTCOURT TO ZWELISHA:
FROM APPROVED TAXI RANK IN ZWELITSHA LOCATION AND TURN LEFT INTO P29 NTABAMHLOPHE ROAD LOADING AND OFFLOADING ALONG THE
WAY. UP TO WEMBEZI, PROCEED ALONG P29, INTO MARTIN ROAD, HELLET ROAD, RICHMOND ROAD, CONNOR STREET ,TURN INTO ALEXANDRA STREET INTO TAXI RANK AND RETURN ALONG THE FORWARD ROUTE IN REVERSE.

12.18

KZPRERC2796246 - ESTCOURT TO KHWEZI FROM APPROVED TAXI RANK IN ESTCOURT WITH PASSENGERS TURN RIGHT INTO ALEXANDRA STREET CROSSING ROBOTS TURN RIGHT PATERSON STREET, LEFT INTO ALBERT STREET DROP/PICK ALONG LEFT LORNE STREET CROSSING THE BRIDGE DROP/PICK PROCEED, TURN LEFT KEMPS ROAD, PROCEED STRAIGHT THEN RIGHT UNNAMED ROAD TO KHWEZI DROPPING OFF PASSENGERS AND PICKING UP PASSENGERS ALONG ROAD IN

REVERSE ROUTES TO ESTCOURT TAXI RANK.

ALTERNATIVE BACKWARD ROUTE:

FROM KHWEZI UNNMAED ROADS WITH PASSENGERS INTO LEFT KEMPS ROAD, TURN RIGHT R103 CROSSING THE BRIDGE BECOMES LORNE STREET

STRAIGHT TILL HARDING STREET LEFT ALBERT STREET RIGHT PHILIP STREET THEN RIGHT INTO APPROVED TAXI RANK IN ESTCOURT

DROPPING RICHING BASSENGERS



LGKZNG43-2023-JAN

**REGION: ALL** 

Application Number: APP0149199

Applicant: SI PHOSWA ID NO. 6509285375089 Association: NOT AVAILABLE 3)

**Existing Licence Holder:** NOT APPLICABLE **ID NO.** NOT APPLICABLE 5)

Type of application: NEW OPERATING LICENCE 7)

Vehicle Type: MINIBUS 9) 11) Region: UMGUNGUNDLOVU

Gazette Number: LGKZNG43-2023-JAN 2)

**Applicant Address:** P O BOX 2928 PIETERMARITZBURG 4)

Existing Licence Holder Address: NOT APPLICABLE 6)

Operating Licence Number: NOTAVAILABLE 8)

1 X 15 (SEATED) + 0 (STANDING) 10)

KZPRERC2896990 - 20593 GEZUBUSO TO PRE-ARRANGED PICK-UP POINTS WITHIN THE PROVINCE OF KWAZULU NATAL FROM SUCH POINTS AND RETURN. 12.1



LGKZNG43-2023-JAN

**REGION: ALL** 

Application Number: APP0149200 1)

3) Applicant: HB MABASO ID NO. 6609235727080

Association: ESTCOURT DISTRICT TAXI ASSOCIATION

Existing Licence Holder: NOT APPLICABLE 5)

**ID NO.** NOT APPLICABLE

4) Applicant Address:

Gazette Number: LGKZNG43-2023-JAN

O BOX 50055 **ESTCOURT** 

**Existing Licence Holder Address:** 6)

NOT APPLICABLE

Type of application: NEW OPERATING LICENCE 7)

Vehicle Type: MINIBUS 9) Region: UTHUKELA 11)

8) **Operating Licence Number: NOTAVAILABLE** 

1 X 15 (SEATED) + 0 (STANDING) 10)

12.1 2202EK2202EN00050211 - WEMBEZI TO ESCOURT

> FROM APPROVED TAXI RANK IN WEMBEZI TO APPROVED TAXI RANK IN ESCOURT AND WEMBEZI RANK, INTO LONGHOMES, MAHHASHINI, KHWEZI, V. Q. DEPO, FIVE ROOM, NKWEZELA, TURN LEFT TO LOCKSLOY, NEWLANDS, LOADING AND OFFLOADING AND TURN INTO C SECTION LOADING AND OFFLOADING TURN RIGHT INTO P29 NTABAMHLOPHE ROAD INTO MARTIN ROAD, HELLET ROAD, CONNOR STREET AND TURN LEFT INTO ALEXANDRA STREET INTO TAXI RANK, OFFLOADING AND LOADING AND RETURN ALONG THE FORWARD ROUTE IN REVERSE.

2)

ALTERNATIVE ROUTE

FROM P29 NTABAMHLOPHE ROAD, INTO HARRY MILLER ROAD, SUBWAY ROAD, ALBERT STREET, PHILLIP STREET, AND TURN RIGHT INTO ALEXANDRA STREET INTO TAXI RANK. OFFLOADING, LOADING AND RETURN THE FORWARD ROUTE IN REVERSE.

SETTING DOWN AND PICKING UP PASSENGERS:

1. BACON FACTORY ROAD R103 INTO CONNOR STREET INTO ALEXANDRA STREET INTO TAXI RANK.

- 2. NARROWTEX INTO LOSKOP ROAD.
  3. MASONITE INTO BROOMCLIFFE ROAD.
  4. MASONITE INTO BANK ROAD.

- 5. MOSAIC INTO BANK ROAD.

2202EN2202DR10050199 - HLATHIKHULU TO MOOI RIVER 12.2

> FROM HLATHIKHULU TAXI RANK, INTO P169, PROCEED TO P1-7, INTO K. P. X. 0088 MOOI RIVER TAXI RANK AND RETURN ALONG THE FORWARD ROUTE IN REVERSE.

12.3 2202EN2202EN00050177 - CHARTER: FROM ESTCOURT TAXI RANK TO POINT WITHIN THE PROVINCE KZN ONLY. NO PICKING OR SETTING DOWN OF PASSENGERS EN ROUTE.

12.4

2202EN2202EN00050181 - CORNFIELDS TO ESCOURT FROM APPROVED TAXI RANK IN CORNFIELDS ALONG D489 LEFT INTO R74, LEFT INTO R103, INTO LORNE STREET, INTO HARDING STREET, INTO ALEXANDRA STREET TO APPROVED TAXI RANK IN ALEXANDRA STREET AND RETURN ALONG THE FORWARD ROUTE IN REVERSE (SUBJECT TO RESTRICTION NUMBER 5, PICKING UP AND SETTING DOWN ENROUTE).

ALTERNATIVE ROUTE

FROM APPROVED TAXI RANK IN FRERE, TURN RIGHT INTO R103, INTO LORNE STREET, INTO HARDING STREET, TURN INTO ALEXANDRA STREET INTO APPROVED TAXI RANK IN ALEXANDRA STREET AND RETURN ALONG FORWARD ROUTE IN REVERSE.
SETTING DOWN AND PICKING UP PASSENGERS.

- 1. BACON FACTORY ROAD R103 INTO CONNOR STREET INTO ALEXANDRA STREET INTO TAXI RANK. 2. NARROWTEX INTO LOSKOP ROAD.
- 3. MASONITE INTO BROOMCLIFFE ROAD.
- MASONITE INTO BANK ROAD. 5. MOSAIC INTO BANK ROAD.

12.5

2202EN2002EN20050182 - DUTCH GOODHOME - ESTCOURT
FROM APPROVED TAXI RANK IN D1246, DUTCH GOODHOME TURN RIGHT TO P29 LOADING TOWARDS ESCOURT PASS UMTSHEZI HIGH SCHOOL,
PROCEED ALONG P29 OFFLOADING, PASS SHAYAMOYA, NEWLANDS, LOCKSLOY, WEMBEZI TOWNSHIP ALONG P29 INTO MARTIN ROAD, HELLET
ROAD, RICHMOND ROAD, CONNOR STREET, TURN LEFT TO ALEXANDRA STREET INTO TAXI RANK OFFLOAD AND LOAD AND RETURN ALONG FORWARD ROUTE IN REVERSE.

ALTERNATIVE ROUTE

FROM P29 INTO HARRY MILLER ROAD, ALBERT STREET, INTO PHILLIP STREET AND ALONG ALEXANDRA STREET, INTO TAXI RANK.

2202EN2202EN00050183 - ESTCOURT TO MABHALONINI 12.6

FROM APPROVED TAXI RANK IN MABHALONINI, INTO AND ALONG R103, INTO DRUMMOND ROAD, LEFT INTO ALBERT STREET, RIGHT INTO PHILLIP STREET, INTO ALEXANDRA STREET, INTO ALEXANDRA STREET TAXI RANK AND RETURN ALONG THE FORWARD ROUTE IN REVERSE.

2202EN2202EN00050184 - ESIGODLWENI TO ESTCOURT 12.7

FROM APPROVED TAXI RANK IN ESIGODLWENI, INTO R17, INTO AND ALONG R103, INTO LORNE STREET, INTO HARDING STREET, INTO ALEXANDRA STREET, INTO ALEXANDRA TAXI RANK AND RETURN ALONG FORWARD ROUTE IN REVERSE.



LGKZNG43-2023-JAN

**REGION: ALL** 

### 12.8 2202EN2202EN00050198 - HLATHIKHULU TO ESCOURT

FROM APPROVED TAXI RANK IN HLATHIKHULU INTO C1326, INTO P391, ALONG D1240, PROCEED ALONG P28-9 VIA NHLALAKAHLE NTABAMHLOPHE POLICE STATION, TURN TO P29 LOADING ALONG THE ROUTE UP DUTCH GOODHOME, OFFLOADING ONLY ALONG P29 INTO MARTIN ROAD, HELLET ROAD, RICHMOND ROAD, CONNOR STREET, TURN LET INTO ALEXANDRA STREET INTO TAXI RANK ESCOURT AND RETURN ALONG FORWARD ROUTE IN REVERSE.

SROM APPROVED TAXI RANK IN HLATHIKHULU P170, INTO R103, INTO DRUMMOND ROAD, INTO ALBERT STREET INTO HARDING STREET, INTO ALEXANDRA STREET RANK ESCOURT, DIRECT AND RETURN

OTT.

HEROM APPROVED TAXI RANK IN HLATHIKHULU P171 INTO R103, INTO P29, HARRY MILLER ROAD, SUBWAY ROAD, ALBERT STREET, PHILLIP STREET, ALONG ALEXANDRA STREET INTO TAXI RANK ESCOURT AND RETURN.

FROM APPROVED TAXI RANK IN HLATHIKHULU INTO P28 JOIN P379, PASSING KWADLAMINI, KWANDABA, JOIN P29, PROCEED TO HARRY MILLER ROAD, SUBWAY ROAD, INTO ALBERT STREET, PHILLIP STREET, ALEXANDRA STREET, INTO TAXI RANK ESCOURT. OFFLOADING, LOADING AND RETURN.

SETTING DOWN AND PICKING UP PASSENGERS:

- 1. BACON FACTORY ROAD R103 INTO CONNOR STREET INTO ALEXANDRA STREET INTO TAXI RANK.
- 2. NARROWTEX INTO LOSKOP ROAD; 3. MASONITE INTO BROOMCLIFFE RO 4. MASONITE INTO BANK ROAD; AND

- MOSAIC INTO BANK ROAD.

### 12.9 2202EN2202EN00050200 - ESCOURT TO HOSPITAL.

FROM ALEXANDRA TAXI RANK RIGHT INTO HARDING STREET, LEFT INTO ALBERT STREET, RIGHT INTO DRUMMOND ROAD, INTO LORNE STREET (R103), TO HOSPITAL TAXI RANK AND RETURN ALONG R103, INTO LORNE STREET, INTO HARDING STREET, INTO ALEXANDRA STREET INTO THE TAXI RANK

OR

ESCOURT TAXI RANK INTO ALEXANDRA STREET, LEFT INTO HARDING STREET, INTO THE R103 AND PROCEED TO COLITA AND RETURN ALONG THE FORWARD ROUTE IN REVERSE.

#### 12.10 2202EN2202EN00050201 - ESCOURT HOSTEL TO ESCOURT

FROM ESCOURT TAXI RANK INTO ALEXANDRA STREET, RIGHT INTO HARDING STREET, LEFT INTO ALBERT STREET, INTO EXTENSION ROAD, INTO DRUMMOND ROAD, LEFT INTO LORNE STREET, INTO R103, LEFT INTO KEMPS ROAD AND PROCEED TO THE HOSTEL TAXI RANK AND RETURN ALONG THE FORWARD ROUTE IN REVERSE

### 12.11 2202EN2202EN00050203 - ESTCOURT TO KWA-DLAMINI

PROM APPROVED TAXI RANK IN KWA-DLAMINI INTO P379 LOADING AND OFFLOADING INTO EMTSHEZI HIGH SCHOOL AND TURN RIGHT INTO P29 NTABAMHLOPHE ROAD, OFFLOADING ONLY, PASS SHAYAMOYA, NEWLANDS, LOCKSLOY AND WEMBEZI, INTO MARTIN ROAD, HELLET ROAD, RICHMOND ROAD, CONNOR STREET, TURN LEFT INTO ALEXANDRA STREET INTO TAXI RANK AND RETURN THE FORWARD ROUTE IN REVERSE.

FROM P29 INTO HARRY MILLER ROAD, SUBWAY ROAD, ALBERT STREET, PHILLIP STREET, ALONG ALEXANDRA STREET INTO TAXI RANK OFFI OADING I OADING AND RETURN

P29 INTO HARRY MILLER ROAD, SUBWAY ROAD, ALBERT STREET, PHILLIP STREET, ALONG ALEXANDRA STREET INTO TAXI RANK OFFLOADING, LOADING AND RETURN.

### 2202EN2202EN00050204 - MHUBHENI TO ESTCOURT 12.12

22/J2EN/20/2EN/20030204 - MHUBBHENI TO ESTOUDHI FROM MHUBHENI TAXI RANK INTO D1381 LOADING AND OFFLOADING ALONG THE WAY. PASS GREYSTONE, HILTON FARM, WEMBEZI OFFLOADING AND TURN RIGHT INTO P29 NTABAMHLOPHE ROAD, OFFLOADING, INTO MARTIN ROAD, HELLET ROAD, RICHMOND ROAD, CONNOR STREET, AND TURN LEFT INTO ALEXANDRA STREET INTO TAXI RANK AND RETURN ALONG THE FORWARD ROUTE IN REVERSE. FROM MHUBHENI ALONG P17, DALTON, LOADING AND OFFLOADING ALONG THE WAY, PASS GREYSTONE, BLUE HAZE, INTO P29 NTABAMHLOPHE ROAD, INTO MARTIN ROAD, HELLET ROAD, CONNOR STREET, AND TURN LEFT INTO ALEXANDRA STREET, INTO TAXI RANK, OFFLOADING, LOADING

FROM P29 INTO HARRY MILLER ROAD, RIGHT INTO SUBWAY ROAD, RIGHT INTO ALBERT STREET, LEFT INTO PHILLIP STREET, INTO ALEXANDRA STREET, INTO THE TAXI RANK AND RETURN.

FROM P29, INTO HARY MILLER ROAD, INTO SUBWAY ROAD, INTO ALBERT STREET INTO PHILLIPS STREET INTO ALEXANDRA STREET INTO TAXI RANK

### 12.13 2202EN2202EN00050205 - MDWEBU TO ESCOURT

FROM APPROVED TAXI RANK IN NDWEBU INTO AND ALONG D1382, LEFT INTO P29, PASS EMTSHEZI HIGH SCHOOL, SHAYAMOYA, NEWLANDS, LOCHSLOY, WEMBEZI, INTO MARTIN ROAD, HELLET ROAD, RICHMOND ROAD, CONNOR STREET, LEFT INTO ALEXANDRA STREET, INTO TAXI RANK AND RETURN ALONG THE FORWARD IN REVERSE.

### 12.14 2202EN2202EN00050206 - PHAPHAKHULU TO ESCOURT

FROM APPROVED TAXI RANK IN PHAPHAKHULU, INTO SAGITTARIUS AVENUE, PHAPHAKHULU INTO R74, WEENEN ROAD AND LEFT TO ESIGODLWENI, LOADING AND OFFLOADING AND TURN RIGHT INTO R74, INTO R103, INTO LORNE STREET, INTO HARDING STREET AND TURN RIGHT INTO ALEXANDRA STREET INTO THE TAXI RANK, OFFLOADING, LOADING AND RETURN ALONG THE FORWARD ROUTE IN REVERSE.



LGKZNG43-2023-JAN

**REGION: ALL** 

### 2202EN2202EN00050207 - SHAYAMOYA TO ESCOURT. 12.15

FROM APPROVED TAXI RANK IN KWA-XABA STORE, INTO BOSHI, INTO SHAYAMOYA A, INTO SHAYAMOYA B , RIGHT INTO P29, NTABAMHLOPHE ROAD, LOADING AND OFFLOADING, PASS SHAYAMOYA, NEWLANDS, LOCHSLOY, WEMBEZI, OFFLOADING ONLY, INTO MARTIN ROAD, INTO HELLET ROAD, RICHMOND ROAD, CONNOR STREET, INTO ALEXANDRA STREET INTO THE TAXI RANK. OFFLOADING, LOADING AND RETURN ALONG THE FORWARD ROUTE IN REVERSE.

FROM P29 INTO HARRY MILLER ROAD, SUBWAY ROAD, ALBERT STREET, ALONG ALEXANDRA STREET INTO THE TAXI RANK AND RETURN ALONG THE FORWARD ROUTE IN REVERSE.

SETTING DOWN AND PICKING UP PASSENGERS:

1.BACON FACTORY ROAD R103 INTO CONNOR STREET INTO ALEXANDRA STREET INTO TAXI RANK.

2.NARROWTEX INTO LOSKOP ROAD.

3.MASONITE INTO BROOMCLIFFE ROAD.

4.MASONITE INTO BANK ROAD. 5.MOSAIC INTO BANK ROAD.

### 12.16 2202EN2202EN00050208 - ESTCOURT TO ESTCOURT

ZZOZENIZZOZENOU030208 - ESTOUGHT TO ESTOUGHT TO ESTOUGHT TO FROM APPROVED TAXI RANK IN MYUNDLWENI KWANDABA, MHLUNGWINI SCHOOL, A 1416, LOADING AND OFFLOADING INTO EMTSHEZI HIGH SCHOOL, INTO P29, NTABAMHLOPHE ROAD, OFFLOADING ONLY PASS SHAYAMOYA, NEWLANDS, LOCKSLOY, WEMBEZI INTO A MARTIN ROAD, HELLET ROAD, RICHMOND ROAD, CONNOR STREET AND TURN LEFT INTO ALEXANDRA STREET INTO THE TAXI RANK, OFFLOADING AND LOADING AND RETURN ALONG THE FORWARD ROUTE IN REVERSE

### ALTERNATIVE

INTO HARRY MILLER ROAD, SUBWAY ROAD, ALBERT STREET ALONG ALEXANDRA STREET, INTO THE TAXI RANK, OFFLOADING, LOADING FROM P29 INT AND RETURN.

#### 12.17 2202EN2202EN00050210 - SOBABILI TO ESCOURT

FROM APPROVED TAXI RANK IN SOBABILI, INTO AND ALONG D1241, LEFT INTO P29 NTABAMHLOPHE ROAD LOADING AND OFFLOADING. PASS EMTSHEZI HIGH SCHOOL, SHAYAMOYA, NEWLANDS, LOCHSLOY, WEMBEZI INTO MARTIN ROAD, HELLET ROAD, RICHMOND ROAD, CONNOR STREET, TURN LEFT INTO ALEXANDRA STREET INTO THE TAXI RANK AND RETURN ALONG THE FORWARD ROUTE IN REVERSE

### ALTRERANTIVE ROUTE

FROM P29 INTO HARRY MILLER ROAD, SUBWAY ROAD, ALBERT STREET, PHILLIP STREET ALONG ALEXANDRA STREET INTO THE TAXI RANK AND RETURN

SETTING DOWN AND PICKING UP PASSENGERS:

1.BACON FACTORY ROAD R103 INTO CONNOR STREET INTO ALEXANDRA

STREET INTO TAXI RANK.

2.NARROWTEX INTO LOSKOP ROAD.

3.MASONITE INTO BROOMCLIFFE ROAD.

4 MASONITE INTO BANK BOAD 5.MOSAIC INTO BANK ROAD.

### 2202EN2203BL10050215 - ESTCOURT TO ZWELISHA: 12.18

FROM APPROVED TAXI RANK IN ZWELITSHA LOCATION AND TURN LEFT INTO P29 NTABAMHLOPHE ROAD LOADING AND OFFLOADING ALONG THE WAY. UP TO WEMBEZI, PROCEED ALONG P29, INTO MARTIN ROAD, HELLET ROAD, RICHMOND ROAD, CONNOR STREET, TURN INTO ALEXANDRA STREET INTO TAXI RANK AND RETURN ALONG THE FORWARD ROUTE IN REVERSE.

# 12.19

KZPRERC2796246 - ESTCOURT TO KHWEZI FROM APPROVED TAXI RANK IN ESTCOURT WITH PASSENGERS TURN RIGHT INTO ALEXANDRA STREET CROSSING ROBOTS TURN RIGHT PATERSON STREET, LEFT INTO ALBERT STREET DROP/PICK ALONG LEFT LORNE STREET CROSSING THE BRIDGE DROP/PICK PROCEED, TURN LEFT KEMPS ROAD, PROCEED STRAIGHT THEN RIGHT UNNAMED ROAD TO KHWEZI DROPPING OFF PASSENGERS AND PICKING UP PASSENGERS ALONG ROAD IN REVERSE ROUTES TO ESTCOURT TAXI RANK. ALTERNATIVE BACKWARD ROUTE:

ARCHIVATIVE DOCUMENT TO THE PASSENGERS INTO LEFT KEMPS ROAD, TURN RIGHT R103 CROSSING THE BRIDGE BECOMES LORNE STREET STRAIGHT TILL HARDING STREET LEFT ALBERT STREET RIGHT PHILIP STREET THEN RIGHT INTO APPROVED TAXI RANK IN ESTCOURT DROPPING/PICKING PASSENGERS.



LGKZNG43-2023-JAN

**REGION: ALL** 

Application Number: APP0149201 1)

3) Applicant: HB MABASO ID NO. 6609235727080

Association: ESTCOURT DISTRICT TAXI ASSOCIATION

Existing Licence Holder: NOT APPLICABLE 5)

**ID NO.** NOT APPLICABLE

Type of application: NEW OPERATING LICENCE

Vehicle Type: MINIBUS 9)

Region: UTHUKELA 11)

7)

Gazette Number: LGKZNG43-2023-JAN 2)

4) Applicant Address: O BOX 50055 **ESTCOURT** 

**Existing Licence Holder Address:** 6) NOT APPLICABLE

8) **Operating Licence Number: NOTAVAILABLE** 

1 X 15 (SEATED) + 0 (STANDING) 10)

12.1 2202EK2202EN00050211 - WEMBEZI TO ESCOURT

> FROM APPROVED TAXI RANK IN WEMBEZI TO APPROVED TAXI RANK IN ESCOURT AND WEMBEZI RANK, INTO LONGHOMES, MAHHASHINI, KHWEZI, V. Q. DEPO, FIVE ROOM, NKWEZELA, TURN LEFT TO LOCKSLOY, NEWLANDS, LOADING AND OFFLOADING AND TURN INTO C SECTION LOADING AND OFFLOADING TURN RIGHT INTO P29 NTABAMHLOPHE ROAD INTO MARTIN ROAD, HELLET ROAD, CONNOR STREET AND TURN LEFT INTO ALEXANDRA STREET INTO TAXI RANK, OFFLOADING AND LOADING AND RETURN ALONG THE FORWARD ROUTE IN REVERSE.

ALTERNATIVE ROUTE

FROM P29 NTABAMHLOPHE ROAD, INTO HARRY MILLER ROAD, SUBWAY ROAD, ALBERT STREET, PHILLIP STREET, AND TURN RIGHT INTO ALEXANDRA STREET INTO TAXI RANK. OFFLOADING, LOADING AND RETURN THE FORWARD ROUTE IN REVERSE.

SETTING DOWN AND PICKING UP PASSENGERS:

1. BACON FACTORY ROAD R103 INTO CONNOR STREET INTO ALEXANDRA STREET INTO TAXI RANK.

- 2. NARROWTEX INTO LOSKOP ROAD.
  3. MASONITE INTO BROOMCLIFFE ROAD.
  4. MASONITE INTO BANK ROAD.
- 5. MOSAIC INTO BANK ROAD.

2202EN2202DR10050199 - HLATHIKHULU TO MOOI RIVER 12.2

> FROM HLATHIKHULU TAXI RANK, INTO P169, PROCEED TO P1-7, INTO K. P. X. 0088 MOOI RIVER TAXI RANK AND RETURN ALONG THE FORWARD ROUTE IN REVERSE.

12.3 2202EN2202EN00050177 - CHARTER: FROM ESTCOURT TAXI RANK TO POINT WITHIN THE PROVINCE KZN ONLY. NO PICKING OR SETTING DOWN OF PASSENGERS EN ROUTE.

12.4

2202EN2202EN00050181 - CORNFIELDS TO ESCOURT FROM APPROVED TAXI RANK IN CORNFIELDS ALONG D489 LEFT INTO R74, LEFT INTO R103, INTO LORNE STREET, INTO HARDING STREET, INTO ALEXANDRA STREET TO APPROVED TAXI RANK IN ALEXANDRA STREET AND RETURN ALONG THE FORWARD ROUTE IN REVERSE (SUBJECT TO RESTRICTION NUMBER 5, PICKING UP AND SETTING DOWN ENROUTE).

ALTERNATIVE ROUTE

FROM APPROVED TAXI RANK IN FRERE, TURN RIGHT INTO R103, INTO LORNE STREET, INTO HARDING STREET, TURN INTO ALEXANDRA STREET INTO APPROVED TAXI RANK IN ALEXANDRA STREET AND RETURN ALONG FORWARD ROUTE IN REVERSE.
SETTING DOWN AND PICKING UP PASSENGERS.

- 1. BACON FACTORY ROAD R103 INTO CONNOR STREET INTO ALEXANDRA STREET INTO TAXI RANK. 2. NARROWTEX INTO LOSKOP ROAD.
- 3. MASONITE INTO BROOMCLIFFE ROAD.
- MASONITE INTO BANK ROAD. 5. MOSAIC INTO BANK ROAD.

12.5

2202EN2002EN20050182 - DUTCH GOODHOME - ESTCOURT
FROM APPROVED TAXI RANK IN D1246, DUTCH GOODHOME TURN RIGHT TO P29 LOADING TOWARDS ESCOURT PASS UMTSHEZI HIGH SCHOOL,
PROCEED ALONG P29 OFFLOADING, PASS SHAYAMOYA, NEWLANDS, LOCKSLOY, WEMBEZI TOWNSHIP ALONG P29 INTO MARTIN ROAD, HELLET
ROAD, RICHMOND ROAD, CONNOR STREET, TURN LEFT TO ALEXANDRA STREET INTO TAXI RANK OFFLOAD AND LOAD AND RETURN ALONG FORWARD ROUTE IN REVERSE.

ALTERNATIVE ROUTE

FROM P29 INTO HARRY MILLER ROAD, ALBERT STREET, INTO PHILLIP STREET AND ALONG ALEXANDRA STREET, INTO TAXI RANK.

2202EN2202EN00050183 - ESTCOURT TO MABHALONINI 12.6

FROM APPROVED TAXI RANK IN MABHALONINI, INTO AND ALONG R103, INTO DRUMMOND ROAD, LEFT INTO ALBERT STREET, RIGHT INTO PHILLIP STREET, INTO ALEXANDRA STREET, INTO ALEXANDRA STREET TAXI RANK AND RETURN ALONG THE FORWARD ROUTE IN REVERSE.

2202EN2202EN00050184 - ESIGODLWENI TO ESTCOURT 12.7

FROM APPROVED TAXI RANK IN ESIGODLWENI, INTO R17, INTO AND ALONG R103, INTO LORNE STREET, INTO HARDING STREET, INTO ALEXANDRA STREET, INTO ALEXANDRA TAXI RANK AND RETURN ALONG FORWARD ROUTE IN REVERSE.

CONTINUES ON PAGE 258 OF BOOK 3

Printed by and obtainable from the Government Printer, Bosman Street, Private Bag X85, Pretoria, 0001. Contact Centre Tel: 012-748 6200. eMail: info.egazette@gpw.gov.za Publications: Tel: (012) 748 6053, 748 6061, 748 6065



# KwaZulu-Natal Province KwaZulu-Natal Province Isifundazwe saKwaZulu-Natali

# Provincial Gazette • Provinsiale Koerant • Igazethi Yesifundazwe

(Registered at the post office as a newspaper) • (As 'n nuusblad by die poskantoor geregistreer) (Irejistiwee njengephephandaba eposihhovisi)

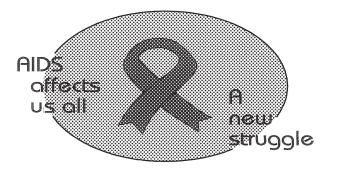
Vol: 17

# **PIETERMARITZBURG**

23 FEBRUARY 2023 23 FEBRUARIE 2023 No: 2513

# Part 3 of 4

# We all have the power to prevent AIDS



Prevention is the cure

AIDS HEWUNE

0800 012 322

DEPARTMENT OF HEALTH

N.B. The Government Printing Works will not be held responsible for the quality of "Hard Copies" or "Electronic Files" submitted for publication purposes







LGKZNG43-2023-JAN

**REGION: ALL** 

### 12.8 2202EN2202EN00050198 - HLATHIKHULU TO ESCOURT

FROM APPROVED TAXI RANK IN HLATHIKHULU INTO C1326, INTO P391, ALONG D1240, PROCEED ALONG P28-9 VIA NHLALAKAHLE NTABAMHLOPHE POLICE STATION, TURN TO P29 LOADING ALONG THE ROUTE UP DUTCH GOODHOME, OFFLOADING ONLY ALONG P29 INTO MARTIN ROAD, HELLET ROAD, RICHMOND ROAD, CONNOR STREET, TURN LET INTO ALEXANDRA STREET INTO TAXI RANK ESCOURT AND RETURN ALONG FORWARD ROUTE IN REVERSE.

SROM APPROVED TAXI RANK IN HLATHIKHULU P170, INTO R103, INTO DRUMMOND ROAD, INTO ALBERT STREET INTO HARDING STREET, INTO ALEXANDRA STREET RANK ESCOURT, DIRECT AND RETURN

ONION TROM APPROVED TAXI RANK IN HLATHIKHULU P171 INTO R103, INTO P29, HARRY MILLER ROAD, SUBWAY ROAD, ALBERT STREET, PHILLIP STREET, ALONG ALEXANDRA STREET INTO TAXI RANK ESCOURT AND RETURN.

FROM APPROVED TAXI RANK IN HLATHIKHULU INTO P28 JOIN P379, PASSING KWADLAMINI, KWANDABA, JOIN P29, PROCEED TO HARRY MILLER ROAD, SUBWAY ROAD, INTO ALBERT STREET, PHILLIP STREET, ALEXANDRA STREET, INTO TAXI RANK ESCOURT. OFFLOADING, LOADING AND RETURN.

SETTING DOWN AND PICKING UP PASSENGERS:

- 1. BACON FACTORY ROAD R103 INTO CONNOR STREET INTO ALEXANDRA STREET INTO TAXI RANK.
- 2. NARROWTEX INTO LOSKOP ROAD; 3. MASONITE INTO BROOMCLIFFE ROAD; 4. MASONITE INTO BANK ROAD; AND
- MOSAIC INTO BANK ROAD.

### 12.9 2202EN2202EN00050201 - ESCOURT HOSTEL TO ESCOURT

FROM ESCOURT TAXI RANK INTO ALEXANDRA STREET, RIGHT INTO HARDING STREET, LEFT INTO ALBERT STREET, INTO EXTENSION ROAD, INTO DRUMMOND ROAD, LEFT INTO LORNE STREET, INTO R103, LEFT INTO KEMPS ROAD AND PROCEED TO THE HOSTEL TAXI RANK AND RETURN ALONG THE FORWARD ROUTE IN REVERSE

### 12.10

2202EN2202EN00050203 - ESTCOURT TO KWA-DLAMINI FROM APPROVED TAXI RANK IN KWA-DLAMINI INTO P379 LOADING AND OFFLOADING INTO EMTSHEZI HIGH SCHOOL AND TURN RIGHT INTO P29 NTABAMHLOPHE ROAD, OFFLOADING ONLY, PASS SHAYAMOYA, NEWLANDS, LOCKSLOY AND WEMBEZI, INTO MARTIN ROAD, HELLET ROAD, RICHMOND ROAD, CONNOR STREET, TURN LEFT INTO ALEXANDRA STREET INTO TAXI RANK AND RETURN THE FORWARD ROUTE IN REVERSE.

FROM P29 INTO HARRY MILLER ROAD, SUBWAY ROAD, ALBERT STREET, PHILLIP STREET, ALONG ALEXANDRA STREET INTO TAXI RANK OFFLOADING, LOADING AND RETURN.

FROM P29 INTO HARRY MILLER ROAD, SUBWAY ROAD, ALBERT STREET, PHILLIP STREET, ALONG ALEXANDRA STREET INTO TAXI RANK OFFLOADING, LOADING AND RETURN.

### 2202EN2202EN00050204 - MHUBHENLTO ESTCOURT 12.11

2202EN2202EN00050204 - MHUBHENI TO ESTCOURT
FROM MHUBHENI TAXI RANK INTO D1381 LOADING AND OFFLOADING ALONG THE WAY. PASS GREYSTONE, HILTON FARM, WEMBEZI OFFLOADING
AND TURN RIGHT INTO P29 NTABAMHLOPHE ROAD, OFFLOADING, INTO MARTIN ROAD, HELLET ROAD, RICHMOND ROAD, CONNOR STREET, AND
TURN LEFT INTO ALEXANDRA STREET INTO TAXI RANK AND RETURN ALONG THE FORWARD ROUTE IN REVERSE.
FROM MHUBHENI ALONG P17, DALTON, LOADING AND OFFLOADING ALONG THE WAY, PASS GREYSTONE, BLUE HAZE, INTO P29 NTABAMHLOPHE

ROAD, INTO MARTIN ROAD, HELLET ROAD, CONNOR STREET, AND TURN LEFT INTO ALEXANDRA STREET, INTO TAXI RANK, OFFLOADING, LOADING AND RETURN

FROM P29 INTO HARRY MILLER ROAD, RIGHT INTO SUBWAY ROAD, RIGHT INTO ALBERT STREET, LEFT INTO PHILLIP STREET, INTO ALEXANDRA STREET, INTO THE TAXI RANK AND RETURN.

FROM P29. INTO HARY MILLER ROAD, INTO SUBWAY ROAD,INTO ALBERT STREET INTO PHILLIPS STREET INTO ALEXANDRA STREET INTO TAXI RANK AND RETURN

### 12.12 2202EN2202EN00050205 - MDWEBU TO ESCOURT

FROM APPROVED TAXI RANK IN NDWEBU INTO AND ALONG D1382, LEFT INTO P29, PASS EMTSHEZI HIGH SCHOOL, SHAYAMOYA, NEWLANDS, LOCHSLOY, WEMBEZI, INTO MARTIN ROAD, HELLET ROAD, RICHMOND ROAD, CONNOR STREET, LEFT INTO ALEXANDRA STREET, INTO TAXI RANK AND RETURN ALONG THE FORWARD IN REVERSE

### 12.13 2202EN2202EN00050206 - PHAPHAKHULU TO ESCOURT

FROM APPROVED TAXI RANK IN PHAPHAKHULU INTO SAGITTARIUS AVENUE. PHAPHAKHULUINTO R74. WEENEN ROAD AND LEET TO ESIGODI WENI LOADING AND OFFLOADING AND TURN RIGHT INTO R74, INTO R103, INTO LORNE STREET, INTO HARDING STREET AND TURN RIGHT INTO ALEXANDRA STREET INTO THE TAXI RANK, OFFLOADING, LOADING AND RETURN ALONG THE FORWARD ROUTE IN REVERSE.

### 12.14 2202EN2202EN00050207 - SHAYAMOYA TO ESCOURT

FROM APPROVED TAXI RANK IN KWA-XABA STORE, INTO BOSHI, INTO SHAYAMOYA A, INTO SHAYAMOYA B, RIGHT INTO P29, NTABAMHLOPHE ROAD, LOADING AND OFFLOADING, PASS SHAYAMOYA, NEWLANDS, LOCHSLOY, WEMBEZI, OFFLOADING ONLY, INTO MELLET ROAD, RICHMOND ROAD, CONNOR STREET, INTO ALEXANDRA STREET INTO THE TAXI RANK. OFFLOADING, LOADING AND RETURN ALONG THE FORWARD ROUTE IN REVERSE.

# ALTERNATIVE ROUTE

FROM P29 INTO HARRY MILLER ROAD, SUBWAY ROAD, ALBERT STREET, ALONG ALEXANDRA STREET INTO THE TAXI RANK AND RETURN ALONG THE FORWARD ROUTE IN REVERSE.

### SETTING DOWN AND PICKING UP PASSENGERS:

1.BACON FACTORY ROAD R103 INTO CONNOR STREET INTO ALEXANDRA

STREET INTO TAXI RANK.

2.NARROWTEX INTO LOSKOP ROAD.

3.MASONITE INTO BROOMCLIFFE ROAD.

4 MASONITE INTO BANK BOAD

5.MOSAIC INTO BANK ROAD



LGKZNG43-2023-JAN

**REGION: ALL** 

12.15

2202EN2202EN00050208 - ESTCOURT TO ESTCOURT
FROM APPROVED TAXI RANK IN MVUNDLWENI KWANDABA, MHLUNGWINI SCHOOL, A 1416, LOADING AND OFFLOADING INTO EMTSHEZI HIGH
SCHOOL, INTO P29, NTABAMHLOPHE ROAD, OFFLOADING ONLY PASS SHAYAMOYA, NEWLANDS, LOCKSLOY, WEMBEZ INTO A MARTIN ROAD, HELLET ROAD, RICHMOND ROAD, CONNOR STREET AND TURN LEFT INTO ALEXANDRA STREET INTO THE TAXI RANK, OFFLOADING AND LOADING AND RETURN ALONG THE FORWARD ROUTE IN REVERSE.

ROM P29 INTO HARRY MILLER ROAD, SUBWAY ROAD, ALBERT STREET ALONG ALEXANDRA STREET, INTO THE TAXI RANK, OFFLOADING, LOADING AND RETURN.

2202EN2202EN00050210 - SOBABILI TO ESCOURT

FROM APPROVED TAXI RANK IN SOBABILI, INTO AND ALONG D1241, LEFT INTO P29 NTABAMHLOPHE ROAD LOADING AND OFFLOADING. PASS EMTSHEZI HIGH SCHOOL, SHAYAMOYA, NEWLANDS, LOCHSLOY, WEMBEZI INTO MARTIN ROAD, HELLET ROAD, RICHMOND ROAD, CONNOR STREET, TURN LEFT INTO ALEXANDRA STREET INTO THE TAXI RANK AND RETURN ALONG THE FORWARD ROUTE IN REVERSE.

ALTRERANTIVE ROUTE

FROM P29 INTO HARRY MILLER ROAD, SUBWAY ROAD, ALBERT STREET, PHILLIP STREET ALONG ALEXANDRA STREET INTO THE TAXI RANK AND RETURN.

SETTING DOWN AND PICKING UP PASSENGERS:

1.BACON FACTORY ROAD R103 INTO CONNOR STREET INTO ALEXANDRA

STREET INTO TAXI RANK.

2.NARROWTEX INTO LOSKOP ROAD.

3.MASONITE INTO BROOMCLIFFE ROAD.

4.MASONITE INTO BANK ROAD 5.MOSAIC INTO BANK ROAD.

12.17

2202EN2203BL10050215 - ESTCOURT TO ZWELISHA:
FROM APPROVED TAXI RANK IN ZWELITSHA LOCATION AND TURN LEFT INTO P29 NTABAMHLOPHE ROAD LOADING AND OFFLOADING ALONG THE
WAY. UP TO WEMBEZI, PROCEED ALONG P29, INTO MARTIN ROAD, HELLET ROAD, RICHMOND ROAD, CONNOR STREET ,TURN INTO ALEXANDRA STREET INTO TAXI RANK AND RETURN ALONG THE FORWARD ROUTE IN REVERSE.

12.18

KZPRERC2796246 - ESTCOURT TO KHWEZI FROM APPROVED TAXI RANK IN ESTCOURT WITH PASSENGERS TURN RIGHT INTO ALEXANDRA STREET CROSSING ROBOTS TURN RIGHT PATERSON STREET, LEFT INTO ALBERT STREET DROP/PICK ALONG LEFT LORNE STREET CROSSING THE BRIDGE DROP/PICK PROCEED, TURN LEFT KEMPS ROAD, PROCEED STRAIGHT THEN RIGHT UNNAMED ROAD TO KHWEZI DROPPING OFF PASSENGERS AND PICKING UP PASSENGERS ALONG ROAD IN

REVERSE ROUTES TO ESTCOURT TAXI RANK.

ALTERNATIVE BACKWARD ROUTE:

FROM KHWEZI UNNMAED ROADS WITH PASSENGERS INTO LEFT KEMPS ROAD, TURN RIGHT R103 CROSSING THE BRIDGE BECOMES LORNE STREET

STRAIGHT TILL HARDING STREET LEFT ALBERT STREET RIGHT PHILIP STREET THEN RIGHT INTO APPROVED TAXI RANK IN ESTCOURT

DROPPING RICHING BASSENGERS



LGKZNG43-2023-JAN

**REGION: ALL** 

Application Number: APP0149203 1)

3) Applicant: KR KHUMALO ID NO. 6810045683089

Association: ESTCOURT DISTRICT TAXI ASSOCIATION

Existing Licence Holder: NOT APPLICABLE 5)

**ID NO.** NOT APPLICABLE

Type of application: NEW OPERATING LICENCE 7)

Vehicle Type: MINIBUS 9)

Region: UTHUKELA 11)

Gazette Number: LGKZNG43-2023-JAN 2)

4) Applicant Address: O BOX 550141 **ESTCOURT** 

**Existing Licence Holder Address:** 6) NOT APPLICABLE

8) **Operating Licence Number: NOTAVAILABLE** 

1 X 14 (SEATED) + 0 (STANDING) 10)

12.1 2202EK2202EN00050211 - WEMBEZI TO ESCOURT

> FROM APPROVED TAXI RANK IN WEMBEZI TO APPROVED TAXI RANK IN ESCOURT AND WEMBEZI RANK, INTO LONGHOMES, MAHHASHINI, KHWEZI, V. Q. DEPO, FIVE ROOM, NKWEZELA, TURN LEFT TO LOCKSLOY, NEWLANDS, LOADING AND OFFLOADING AND TURN INTO C SECTION LOADING AND OFFLOADING TURN RIGHT INTO P29 NTABAMHLOPHE ROAD INTO MARTIN ROAD, HELLET ROAD, CONNOR STREET AND TURN LEFT INTO ALEXANDRA STREET INTO TAXI RANK, OFFLOADING AND LOADING AND RETURN ALONG THE FORWARD ROUTE IN REVERSE.

ALTERNATIVE ROUTE

FROM P29 NTABAMHLOPHE ROAD, INTO HARRY MILLER ROAD, SUBWAY ROAD, ALBERT STREET, PHILLIP STREET, AND TURN RIGHT INTO ALEXANDRA STREET INTO TAXI RANK. OFFLOADING, LOADING AND RETURN THE FORWARD ROUTE IN REVERSE.

SETTING DOWN AND PICKING UP PASSENGERS:

1. BACON FACTORY ROAD R103 INTO CONNOR STREET INTO ALEXANDRA STREET INTO TAXI RANK.

- 2. NARROWTEX INTO LOSKOP ROAD.
  3. MASONITE INTO BROOMCLIFFE ROAD.
  4. MASONITE INTO BANK ROAD.

- 5. MOSAIC INTO BANK ROAD.

2202EN2202DR10050199 - HLATHIKHULU TO MOOI RIVER 12.2

> FROM HLATHIKHULU TAXI RANK, INTO P169, PROCEED TO P1-7, INTO K. P. X. 0088 MOOI RIVER TAXI RANK AND RETURN ALONG THE FORWARD ROUTE IN REVERSE.

12.3 2202EN2202EN00050177 - CHARTER: FROM ESTCOURT TAXI RANK TO POINT WITHIN THE PROVINCE KZN ONLY. NO PICKING OR SETTING DOWN OF PASSENGERS EN ROUTE.

12.4

2202EN2202EN00050181 - CORNFIELDS TO ESCOURT FROM APPROVED TAXI RANK IN CORNFIELDS ALONG D489 LEFT INTO R74, LEFT INTO R103, INTO LORNE STREET, INTO HARDING STREET, INTO ALEXANDRA STREET TO APPROVED TAXI RANK IN ALEXANDRA STREET AND RETURN ALONG THE FORWARD ROUTE IN REVERSE (SUBJECT TO RESTRICTION NUMBER 5, PICKING UP AND SETTING DOWN ENROUTE).

ALTERNATIVE ROUTE

FROM APPROVED TAXI RANK IN FRERE, TURN RIGHT INTO R103, INTO LORNE STREET, INTO HARDING STREET, TURN INTO ALEXANDRA STREET INTO APPROVED TAXI RANK IN ALEXANDRA STREET AND RETURN ALONG FORWARD ROUTE IN REVERSE.
SETTING DOWN AND PICKING UP PASSENGERS.

- 1. BACON FACTORY ROAD R103 INTO CONNOR STREET INTO ALEXANDRA STREET INTO TAXI RANK. 2. NARROWTEX INTO LOSKOP ROAD.
- 3. MASONITE INTO BROOMCLIFFE ROAD. MASONITE INTO BANK ROAD.
- 5. MOSAIC INTO BANK ROAD.

12.5

2202EN202EN20050182 - DUTCH GOODHOME - ESTCOURT
FROM APPROVED TAXI RANK IN D1246, DUTCH GOODHOME TURN RIGHT TO P29 LOADING TOWARDS ESCOURT PASS UMTSHEZI HIGH SCHOOL,
PROCEED ALONG P29 OFFLOADING, PASS SHAYAMOYA, NEWLANDS, LOCKSLOY, WEMBEZI TOWNSHIP ALONG P29 INTO MARTIN ROAD, HELLET
ROAD, RICHMOND ROAD, CONNOR STREET, TURN LEFT TO ALEXANDRA STREET INTO TAXI RANK OFFLOAD AND LOAD AND RETURN ALONG FORWARD ROUTE IN REVERSE.

FROM P29 INTO HARRY MILLER ROAD, ALBERT STREET, INTO PHILLIP STREET AND ALONG ALEXANDRA STREET, INTO TAXI RANK.

2202EN2202EN00050183 - ESTCOURT TO MABHALONINI 12.6

FROM APPROVED TAXI RANK IN MABHALONINI, INTO AND ALONG R103, INTO DRUMMOND ROAD, LEFT INTO ALBERT STREET, RIGHT INTO PHILLIP STREET, INTO ALEXANDRA STREET, INTO ALEXANDRA STREET TAXI RANK AND RETURN ALONG THE FORWARD ROUTE IN REVERSE.

2202EN2202EN00050184 - ESIGODLWENI TO ESTCOURT 12.7

FROM APPROVED TAXI RANK IN ESIGODLWENI, INTO R17, INTO AND ALONG R103, INTO LORNE STREET, INTO HARDING STREET, INTO ALEXANDRA STREET, INTO ALEXANDRA TAXI RANK AND RETURN ALONG FORWARD ROUTE IN REVERSE.



LGKZNG43-2023-JAN

**REGION: ALL** 

### 12.8 2202EN2202EN00050198 - HLATHIKHULU TO ESCOURT

FROM APPROVED TAXI RANK IN HLATHIKHULU INTO C1326, INTO P391, ALONG D1240, PROCEED ALONG P28-9 VIA NHLALAKAHLE NTABAMHLOPHE POLICE STATION, TURN TO P29 LOADING ALONG THE ROUTE UP DUTCH GOODHOME, OFFLOADING ONLY ALONG P29 INTO MARTIN ROAD, HELLET ROAD, RICHMOND ROAD, CONNOR STREET, TURN LET INTO ALEXANDRA STREET INTO TAXI RANK ESCOURT AND RETURN ALONG FORWARD ROUTE IN REVERSE.

SROM APPROVED TAXI RANK IN HLATHIKHULU P170, INTO R103, INTO DRUMMOND ROAD, INTO ALBERT STREET INTO HARDING STREET, INTO ALEXANDRA STREET RANK ESCOURT, DIRECT AND RETURN

ONION TROM APPROVED TAXI RANK IN HLATHIKHULU P171 INTO R103, INTO P29, HARRY MILLER ROAD, SUBWAY ROAD, ALBERT STREET, PHILLIP STREET, ALONG ALEXANDRA STREET INTO TAXI RANK ESCOURT AND RETURN.

FROM APPROVED TAXI RANK IN HLATHIKHULU INTO P28 JOIN P379, PASSING KWADLAMINI, KWANDABA, JOIN P29, PROCEED TO HARRY MILLER ROAD, SUBWAY ROAD, INTO ALBERT STREET, PHILLIP STREET, ALEXANDRA STREET, INTO TAXI RANK ESCOURT. OFFLOADING, LOADING AND RETURN.

SETTING DOWN AND PICKING UP PASSENGERS:

- 1. BACON FACTORY ROAD R103 INTO CONNOR STREET INTO ALEXANDRA STREET INTO TAXI RANK.
- 2. NARROWTEX INTO LOSKOP ROAD; 3. MASONITE INTO BROOMCLIFFE ROAD; 4. MASONITE INTO BANK ROAD; AND
- MOSAIC INTO BANK ROAD.

### 2202EN2202EN00050201 - ESCOURT HOSTEL TO ESCOURT 12.9

FROM ESCOURT TAXI RANK INTO ALEXANDRA STREET, RIGHT INTO HARDING STREET, LEFT INTO ALBERT STREET, INTO EXTENSION ROAD, INTO DRUMMOND ROAD, LEFT INTO LORNE STREET, INTO R103, LEFT INTO KEMPS ROAD AND PROCEED TO THE HOSTEL TAXI RANK AND RETURN ALONG THE FORWARD ROUTE IN REVERSE

### 12.10

2202EN2202EN00050203 - ESTCOURT TO KWA-DLAMINI FROM APPROVED TAXI RANK IN KWA-DLAMINI INTO P379 LOADING AND OFFLOADING INTO EMTSHEZI HIGH SCHOOL AND TURN RIGHT INTO P29 NTABAMHLOPHE ROAD, OFFLOADING ONLY, PASS SHAYAMOYA, NEWLANDS, LOCKSLOY AND WEMBEZI, INTO MARTIN ROAD, HELLET ROAD, RICHMOND ROAD, CONNOR STREET, TURN LEFT INTO ALEXANDRA STREET INTO TAXI RANK AND RETURN THE FORWARD ROUTE IN REVERSE.

FROM P29 INTO HARRY MILLER ROAD, SUBWAY ROAD, ALBERT STREET, PHILLIP STREET, ALONG ALEXANDRA STREET INTO TAXI RANK OFFLOADING, LOADING AND RETURN.

FROM P29 INTO HARRY MILLER ROAD, SUBWAY ROAD, ALBERT STREET, PHILLIP STREET, ALONG ALEXANDRA STREET INTO TAXI RANK OFFLOADING, LOADING AND RETURN.

### 2202EN2202EN00050204 - MHUBHENLTO ESTCOURT 12.11

2202EN2202EN00050204 - MHUBHENI TO ESTCOURT
FROM MHUBHENI TAXI RANK INTO D1381 LOADING AND OFFLOADING ALONG THE WAY. PASS GREYSTONE, HILTON FARM, WEMBEZI OFFLOADING
AND TURN RIGHT INTO P29 NTABAMHLOPHE ROAD, OFFLOADING, INTO MARTIN ROAD, HELLET ROAD, RICHMOND ROAD, CONNOR STREET, AND
TURN LEFT INTO ALEXANDRA STREET INTO TAXI RANK AND RETURN ALONG THE FORWARD ROUTE IN REVERSE.
FROM MHUBHENI ALONG P17, DALTON, LOADING AND OFFLOADING ALONG THE WAY, PASS GREYSTONE, BLUE HAZE, INTO P29 NTABAMHLOPHE

ROAD, INTO MARTIN ROAD, HELLET ROAD, CONNOR STREET, AND TURN LEFT INTO ALEXANDRA STREET, INTO TAXI RANK, OFFLOADING, LOADING AND RETURN

FROM P29 INTO HARRY MILLER ROAD, RIGHT INTO SUBWAY ROAD, RIGHT INTO ALBERT STREET, LEFT INTO PHILLIP STREET, INTO ALEXANDRA STREET, INTO THE TAXI RANK AND RETURN.

FROM P29. INTO HARY MILLER ROAD, INTO SUBWAY ROAD,INTO ALBERT STREET INTO PHILLIPS STREET INTO ALEXANDRA STREET INTO TAXI RANK AND RETURN

12.12 2202EN2202EN00050205 - MDWEBU TO ESCOURT

> FROM APPROVED TAXI RANK IN NDWEBU INTO AND ALONG D1382, LEFT INTO P29, PASS EMTSHEZI HIGH SCHOOL, SHAYAMOYA, NEWLANDS, LOCHSLOY, WEMBEZI, INTO MARTIN ROAD, HELLET ROAD, RICHMOND ROAD, CONNOR STREET, LEFT INTO ALEXANDRA STREET, INTO TAXI RANK AND RETURN ALONG THE FORWARD IN REVERSE

### 12.13 2202EN2202EN00050206 - PHAPHAKHULU TO ESCOURT

FROM APPROVED TAXI RANK IN PHAPHAKHULU INTO SAGITTARIUS AVENUE. PHAPHAKHULUINTO R74. WEENEN ROAD AND LEET TO ESIGODI WENI LOADING AND OFFLOADING AND TURN RIGHT INTO R74, INTO R103, INTO LORNE STREET, INTO HARDING STREET AND TURN RIGHT INTO ALEXANDRA STREET INTO THE TAXI RANK, OFFLOADING, LOADING AND RETURN ALONG THE FORWARD ROUTE IN REVERSE.

### 12.14 2202EN2202EN00050207 - SHAYAMOYA TO ESCOURT

FROM APPROVED TAXI RANK IN KWA-XABA STORE, INTO BOSHI, INTO SHAYAMOYA A, INTO SHAYAMOYA B, RIGHT INTO P29, NTABAMHLOPHE ROAD, LOADING AND OFFLOADING, PASS SHAYAMOYA, NEWLANDS, LOCHSLOY, WEMBEZI, OFFLOADING ONLY, INTO MELLET ROAD, RICHMOND ROAD, CONNOR STREET, INTO ALEXANDRA STREET INTO THE TAXI RANK. OFFLOADING, LOADING AND RETURN ALONG THE FORWARD ROUTE IN REVERSE.

# ALTERNATIVE ROUTE

FROM P29 INTO HARRY MILLER ROAD, SUBWAY ROAD, ALBERT STREET, ALONG ALEXANDRA STREET INTO THE TAXI RANK AND RETURN ALONG THE FORWARD ROUTE IN REVERSE.

SETTING DOWN AND PICKING UP PASSENGERS:

1.BACON FACTORY ROAD R103 INTO CONNOR STREET INTO ALEXANDRA

STREET INTO TAXI RANK.

2.NARROWTEX INTO LOSKOP ROAD.

3.MASONITE INTO BROOMCLIFFE ROAD.

4 MASONITE INTO BANK BOAD

5.MOSAIC INTO BANK ROAD



LGKZNG43-2023-JAN

**REGION: ALL** 

12.15

2202EN2202EN00050208 - ESTCOURT TO ESTCOURT FROM APPROVED TAXI RANK IN MVUNDLWENI KWANDABA, MHLUNGWINI SCHOOL, A 1416, LOADING AND OFFLOADING INTO EMTSHEZI HIGH SCHOOL, INTO P29, NTABAMHLOPHE ROAD, OFFLOADING ONLY PASS SHAYAMOYA, NEWLANDS, LOCKSLOY, WEMBEZI INTO A MARTIN ROAD, HELLET ROAD, RICHMOND ROAD, CONNOR STREET AND TURN LEFT INTO ALEXANDRA STREET INTO THE TAXI RANK, OFFLOADING AND LOADING AND RETURN ALONG THE FORWARD ROUTE IN REVERSE.

ROM P29 INTO HARRY MILLER ROAD, SUBWAY ROAD, ALBERT STREET ALONG ALEXANDRA STREET, INTO THE TAXI RANK, OFFLOADING, LOADING AND RETURN

2202EN2202EN00050210 - SOBABILI TO ESCOURT

FROM APPROVED TAXI RANK IN SOBABILI, INTO AND ALONG D1241, LEFT INTO P29 NTABAMHLOPHE ROAD LOADING AND OFFLOADING. PASS EMTSHEZI HIGH SCHOOL, SHAYAMOYA, NEWLANDS, LOCHSLOY, WEMBEZI INTO MARTIN ROAD, HELLET ROAD, RICHMOND ROAD, CONNOR STREET, TURN LEFT INTO ALEXANDRA STREET INTO THE TAXI RANK AND RETURN ALONG THE FORWARD ROUTE IN REVERSE.

ALTRERANTIVE ROUTE

FROM P29 INTO HARRY MILLER ROAD, SUBWAY ROAD, ALBERT STREET, PHILLIP STREET ALONG ALEXANDRA STREET INTO THE TAXI RANK AND RETURN

SETTING DOWN AND PICKING UP PASSENGERS:

1.BACON FACTORY ROAD R103 INTO CONNOR STREET INTO ALEXANDRA

STREET INTO TAXI RANK.

2.NARROWTEX INTO LOSKOP ROAD.

3.MASONITE INTO BROOMCLIFFE ROAD.

4.MASONITE INTO BANK ROAD 5.MOSAIC INTO BANK ROAD.

12.17

2202EN2202ER10050185 - ESTCOURT TO BERGVILLE
FROM APPROVED TAXI RANK IN ESCOURT , INTO ALEXANDRA STREET, INTO PHILLIP STREET, INTO ALBERT STREET, INTO LOSKOP ROAD, INTO N3,
INTO R74 BERGILLE, INTO R600 , INTO BERGVILLE TAXI RANK. OFFLOAD, LOADING AND RETURN ALONG FORWARD ROUTE IN REVERSE. 6.1
ALTERANTIVE ROUTE FROM APPROVED TAXI RANK IN ESCOURT, INTO ALEXANDRA STREET, INTO BROOMCLIFFE ROAD, TURN RIGHT TO LOSKOP
ROAD INTO P10 PASS LOSKOP, TURN RIGHT INTO R600, TURN LEFT INTO R74, TURN RIGHT INTO WEST STREET, INTO BERGVILLE TAXI RANK
OFFLOAD, LOADING AND RETURN ALONG FORWARD ROUTE IN REVERSE.

12.18

2202EN2203BL10050215 - ESTCOURT TO ZWELISHA: FROM APPROVED TAXI RANK IN ZWELITSHA LOCATION AND TURN LEFT INTO P29 NTABAMHLOPHE ROAD LOADING AND OFFLOADING ALONG THE WAY. UP TO WEMBEZI, PROCEED ALONG P29, INTO MARTIN ROAD, HELLET ROAD, RICHMOND ROAD, CONNOR STREET ,TURN INTO ALEXANDRA STREET INTO TAXI RANK AND RETURN ALONG THE FORWARD ROUTE IN REVERSE.

12.19

KZPRERC2796246 - ESTCOURT TO KHWEZI
FROM APPROVED TAXI RANK IN ESTCOURT WITH PASSENGERS TURN RIGHT INTO ALEXANDRA STREET CROSSING ROBOTS TURN RIGHT PATERSON
STREET, LEFT INTO ALBERT STREET DROP/PICK ALONG LEFT LORNE STREET CROSSING THE BRIDGE DROP/PICK PROCEED, TURN LEFT KEMPS
ROAD, PROCEED STRAIGHT THEN RIGHT UNNAMED ROAD TO KHWEZI DROPPING OFF PASSENGERS AND PICKING UP PASSENGERS ALONG ROAD IN
REVERSE ROUTES TO ESTCOURT TAXI RANK.
ALTERNATIVE BACKWARD ROUTE:
FROM KHWEZI UNNAMED ROADS WITH PASSENGERS INTO LEFT KEMPS ROAD, TURN RIGHT R103 CROSSING THE BRIDGE BECOMES LORNE STREET
STRAIGHT TILL HARDING STREET LEFT ALBERT STREET RIGHT PHILIP STREET THEN RIGHT INTO APPROVED TAXI RANK IN ESTCOURT
DROPPING/PICKING PASSENGERS.



LGKZNG43-2023-JAN

**REGION: ALL** 

Application Number: APP0149204 1)

3) Applicant: KR KHUMALO ID NO. 6810045683089

Association: ESTCOURT DISTRICT TAXI ASSOCIATION

Existing Licence Holder: NOT APPLICABLE 5)

**ID NO.** NOT APPLICABLE

Type of application: NEW OPERATING LICENCE 7)

Vehicle Type: MINIBUS 9) Region: UTHUKELA

11)

Gazette Number: LGKZNG43-2023-JAN 2)

4) Applicant Address: O BOX 550141 **ESTCOURT** 

**Existing Licence Holder Address:** 6) NOT APPLICABLE

8) **Operating Licence Number: NOTAVAILABLE** 

1 X 15 (SEATED) + 0 (STANDING) 10)

12.1 2202EK2202EN00050211 - WEMBEZI TO ESCOURT

> FROM APPROVED TAXI RANK IN WEMBEZI TO APPROVED TAXI RANK IN ESCOURT AND WEMBEZI RANK, INTO LONGHOMES, MAHHASHINI, KHWEZI, V. Q. DEPO, FIVE ROOM, NKWEZELA, TURN LEFT TO LOCKSLOY, NEWLANDS, LOADING AND OFFLOADING AND TURN INTO C SECTION LOADING AND OFFLOADING TURN RIGHT INTO P29 NTABAMHLOPHE ROAD INTO MARTIN ROAD, HELLET ROAD, CONNOR STREET AND TURN LEFT INTO ALEXANDRA STREET INTO TAXI RANK, OFFLOADING AND LOADING AND RETURN ALONG THE FORWARD ROUTE IN REVERSE.

ALTERNATIVE ROUTE

FROM P29 NTABAMHLOPHE ROAD, INTO HARRY MILLER ROAD, SUBWAY ROAD, ALBERT STREET, PHILLIP STREET, AND TURN RIGHT INTO ALEXANDRA STREET INTO TAXI RANK. OFFLOADING, LOADING AND RETURN THE FORWARD ROUTE IN REVERSE.

SETTING DOWN AND PICKING UP PASSENGERS:

1. BACON FACTORY ROAD R103 INTO CONNOR STREET INTO ALEXANDRA STREET INTO TAXI RANK.

2. NARROWTEX INTO LOSKOP ROAD.
3. MASONITE INTO BROOMCLIFFE ROAD.
4. MASONITE INTO BANK ROAD.

5. MOSAIC INTO BANK ROAD.

2202EN2202DR10050199 - HLATHIKHULU TO MOOI RIVER 12.2

> FROM HLATHIKHULU TAXI RANK, INTO P169, PROCEED TO P1-7, INTO K. P. X. 0088 MOOI RIVER TAXI RANK AND RETURN ALONG THE FORWARD ROUTE IN REVERSE.

12.3 2202EN2202EN00050177 - CHARTER: FROM ESTCOURT TAXI RANK TO POINT WITHIN THE PROVINCE KZN ONLY. NO PICKING OR SETTING DOWN OF PASSENGERS EN ROUTE.

12.4

2202EN2202EN00050181 - CORNFIELDS TO ESCOURT FROM APPROVED TAXI RANK IN CORNFIELDS ALONG D489 LEFT INTO R74, LEFT INTO R103, INTO LORNE STREET, INTO HARDING STREET, INTO ALEXANDRA STREET TO APPROVED TAXI RANK IN ALEXANDRA STREET AND RETURN ALONG THE FORWARD ROUTE IN REVERSE (SUBJECT TO RESTRICTION NUMBER 5, PICKING UP AND SETTING DOWN ENROUTE).

ALTERNATIVE ROUTE

FROM APPROVED TAXI RANK IN FRERE, TURN RIGHT INTO R103, INTO LORNE STREET, INTO HARDING STREET, TURN INTO ALEXANDRA STREET INTO APPROVED TAXI RANK IN ALEXANDRA STREET AND RETURN ALONG FORWARD ROUTE IN REVERSE.
SETTING DOWN AND PICKING UP PASSENGERS.

1. BACON FACTORY ROAD R103 INTO CONNOR STREET INTO ALEXANDRA STREET INTO TAXI RANK. 2. NARROWTEX INTO LOSKOP ROAD.

3. MASONITE INTO BROOMCLIFFE ROAD. MASONITE INTO BANK ROAD.

5. MOSAIC INTO BANK ROAD.

12.5

2202EN2002EN20050182 - DUTCH GOODHOME - ESTCOURT
FROM APPROVED TAXI RANK IN D1246, DUTCH GOODHOME TURN RIGHT TO P29 LOADING TOWARDS ESCOURT PASS UMTSHEZI HIGH SCHOOL,
PROCEED ALONG P29 OFFLOADING, PASS SHAYAMOYA, NEWLANDS, LOCKSLOY, WEMBEZI TOWNSHIP ALONG P29 INTO MARTIN ROAD, HELLET
ROAD, RICHMOND ROAD, CONNOR STREET, TURN LEFT TO ALEXANDRA STREET INTO TAXI RANK OFFLOAD AND LOAD AND RETURN ALONG FORWARD ROUTE IN REVERSE.

ALTERNATIVE ROUTE

FROM P29 INTO HARRY MILLER ROAD, ALBERT STREET, INTO PHILLIP STREET AND ALONG ALEXANDRA STREET, INTO TAXI RANK.

2202EN2202EN00050183 - ESTCOURT TO MABHALONINI 12.6

FROM APPROVED TAXI RANK IN MABHALONINI, INTO AND ALONG R103, INTO DRUMMOND ROAD, LEFT INTO ALBERT STREET, RIGHT INTO PHILLIP STREET, INTO ALEXANDRA STREET, INTO ALEXANDRA STREET TAXI RANK AND RETURN ALONG THE FORWARD ROUTE IN REVERSE.

2202EN2202EN00050184 - ESIGODLWENI TO ESTCOURT 12.7

FROM APPROVED TAXI RANK IN ESIGODLWENI, INTO R17, INTO AND ALONG R103, INTO LORNE STREET, INTO HARDING STREET, INTO ALEXANDRA STREET, INTO ALEXANDRA TAXI RANK AND RETURN ALONG FORWARD ROUTE IN REVERSE.



LGKZNG43-2023-JAN

**REGION: ALL** 

### 12.8 2202EN2202EN00050198 - HLATHIKHULU TO ESCOURT

FROM APPROVED TAXI RANK IN HLATHIKHULU INTO C1326, INTO P391, ALONG D1240, PROCEED ALONG P28-9 VIA NHLALAKAHLE NTABAMHLOPHE POLICE STATION, TURN TO P29 LOADING ALONG THE ROUTE UP DUTCH GOODHOME, OFFLOADING ONLY ALONG P29 INTO MARTIN ROAD, HELLET ROAD, RICHMOND ROAD, CONNOR STREET, TURN LET INTO ALEXANDRA STREET INTO TAXI RANK ESCOURT AND RETURN ALONG FORWARD ROUTE IN REVERSE.

SROM APPROVED TAXI RANK IN HLATHIKHULU P170, INTO R103, INTO DRUMMOND ROAD, INTO ALBERT STREET INTO HARDING STREET, INTO ALEXANDRA STREET RANK ESCOURT, DIRECT AND RETURN

ONION TROM APPROVED TAXI RANK IN HLATHIKHULU P171 INTO R103, INTO P29, HARRY MILLER ROAD, SUBWAY ROAD, ALBERT STREET, PHILLIP STREET, ALONG ALEXANDRA STREET INTO TAXI RANK ESCOURT AND RETURN.

FROM APPROVED TAXI RANK IN HLATHIKHULU INTO P28 JOIN P379, PASSING KWADLAMINI, KWANDABA, JOIN P29, PROCEED TO HARRY MILLER ROAD, SUBWAY ROAD, INTO ALBERT STREET, PHILLIP STREET, ALEXANDRA STREET, INTO TAXI RANK ESCOURT. OFFLOADING, LOADING AND RETURN.

SETTING DOWN AND PICKING UP PASSENGERS:

- 1. BACON FACTORY ROAD R103 INTO CONNOR STREET INTO ALEXANDRA STREET INTO TAXI RANK.
- 2. NARROWTEX INTO LOSKOP ROAD; 3. MASONITE INTO BROOMCLIFFE ROAD; 4. MASONITE INTO BANK ROAD; AND
- MOSAIC INTO BANK ROAD.

### 2202EN2202EN00050201 - ESCOURT HOSTEL TO ESCOURT 12.9

FROM ESCOURT TAXI RANK INTO ALEXANDRA STREET, RIGHT INTO HARDING STREET, LEFT INTO ALBERT STREET, INTO EXTENSION ROAD, INTO DRUMMOND ROAD, LEFT INTO LORNE STREET, INTO R103, LEFT INTO KEMPS ROAD AND PROCEED TO THE HOSTEL TAXI RANK AND RETURN ALONG THE FORWARD ROUTE IN REVERSE

### 12.10

2202EN2202EN00050203 - ESTCOURT TO KWA-DLAMINI FROM APPROVED TAXI RANK IN KWA-DLAMINI INTO P379 LOADING AND OFFLOADING INTO EMTSHEZI HIGH SCHOOL AND TURN RIGHT INTO P29 NTABAMHLOPHE ROAD, OFFLOADING ONLY, PASS SHAYAMOYA, NEWLANDS, LOCKSLOY AND WEMBEZI, INTO MARTIN ROAD, HELLET ROAD, RICHMOND ROAD, CONNOR STREET, TURN LEFT INTO ALEXANDRA STREET INTO TAXI RANK AND RETURN THE FORWARD ROUTE IN REVERSE.

FROM P29 INTO HARRY MILLER ROAD, SUBWAY ROAD, ALBERT STREET, PHILLIP STREET, ALONG ALEXANDRA STREET INTO TAXI RANK OFFLOADING, LOADING AND RETURN.

FROM P29 INTO HARRY MILLER ROAD, SUBWAY ROAD, ALBERT STREET, PHILLIP STREET, ALONG ALEXANDRA STREET INTO TAXI RANK OFFLOADING, LOADING AND RETURN.

### 2202EN2202EN00050204 - MHUBHENLTO ESTCOURT 12.11

2202EN2202EN00050204 - MHUBHENI TO ESTCOURT
FROM MHUBHENI TAXI RANK INTO D1381 LOADING AND OFFLOADING ALONG THE WAY. PASS GREYSTONE, HILTON FARM, WEMBEZI OFFLOADING
AND TURN RIGHT INTO P29 NTABAMHLOPHE ROAD, OFFLOADING, INTO MARTIN ROAD, HELLET ROAD, RICHMOND ROAD, CONNOR STREET, AND
TURN LEFT INTO ALEXANDRA STREET INTO TAXI RANK AND RETURN ALONG THE FORWARD ROUTE IN REVERSE.
FROM MHUBHENI ALONG P17, DALTON, LOADING AND OFFLOADING ALONG THE WAY, PASS GREYSTONE, BLUE HAZE, INTO P29 NTABAMHLOPHE

ROAD, INTO MARTIN ROAD, HELLET ROAD, CONNOR STREET, AND TURN LEFT INTO ALEXANDRA STREET, INTO TAXI RANK, OFFLOADING, LOADING AND RETURN

FROM P29 INTO HARRY MILLER ROAD, RIGHT INTO SUBWAY ROAD, RIGHT INTO ALBERT STREET, LEFT INTO PHILLIP STREET, INTO ALEXANDRA STREET, INTO THE TAXI RANK AND RETURN.

FROM P29. INTO HARY MILLER ROAD, INTO SUBWAY ROAD,INTO ALBERT STREET INTO PHILLIPS STREET INTO ALEXANDRA STREET INTO TAXI RANK AND RETURN

12.12 2202EN2202EN00050205 - MDWEBU TO ESCOURT

> FROM APPROVED TAXI RANK IN NDWEBU INTO AND ALONG D1382, LEFT INTO P29, PASS EMTSHEZI HIGH SCHOOL, SHAYAMOYA, NEWLANDS, LOCHSLOY, WEMBEZI, INTO MARTIN ROAD, HELLET ROAD, RICHMOND ROAD, CONNOR STREET, LEFT INTO ALEXANDRA STREET, INTO TAXI RANK AND RETURN ALONG THE FORWARD IN REVERSE

### 12.13 2202EN2202EN00050206 - PHAPHAKHULU TO ESCOURT

FROM APPROVED TAXI RANK IN PHAPHAKHULU INTO SAGITTARIUS AVENUE. PHAPHAKHULUINTO R74. WEENEN ROAD AND LEET TO ESIGODI WENI LOADING AND OFFLOADING AND TURN RIGHT INTO R74, INTO R103, INTO LORNE STREET, INTO HARDING STREET AND TURN RIGHT INTO ALEXANDRA STREET INTO THE TAXI RANK, OFFLOADING, LOADING AND RETURN ALONG THE FORWARD ROUTE IN REVERSE.

### 12.14 2202EN2202EN00050207 - SHAYAMOYA TO ESCOURT

FROM APPROVED TAXI RANK IN KWA-XABA STORE, INTO BOSHI, INTO SHAYAMOYA A, INTO SHAYAMOYA B, RIGHT INTO P29, NTABAMHLOPHE ROAD, LOADING AND OFFLOADING, PASS SHAYAMOYA, NEWLANDS, LOCHSLOY, WEMBEZI, OFFLOADING ONLY, INTO MELLET ROAD, RICHMOND ROAD, CONNOR STREET, INTO ALEXANDRA STREET INTO THE TAXI RANK. OFFLOADING, LOADING AND RETURN ALONG THE FORWARD ROUTE IN REVERSE.

# ALTERNATIVE ROUTE

FROM P29 INTO HARRY MILLER ROAD, SUBWAY ROAD, ALBERT STREET, ALONG ALEXANDRA STREET INTO THE TAXI RANK AND RETURN ALONG THE FORWARD ROUTE IN REVERSE.

### SETTING DOWN AND PICKING UP PASSENGERS:

1.BACON FACTORY ROAD R103 INTO CONNOR STREET INTO ALEXANDRA

STREET INTO TAXI RANK.

2.NARROWTEX INTO LOSKOP ROAD.

3.MASONITE INTO BROOMCLIFFE ROAD.

4 MASONITE INTO BANK BOAD

5.MOSAIC INTO BANK ROAD



LGKZNG43-2023-JAN

**REGION: ALL** 

12.15

2202EN2202EN00050208 - ESTCOURT TO ESTCOURT
FROM APPROVED TAXI RANK IN MVUNDLWENI KWANDABA, MHLUNGWINI SCHOOL, A 1416, LOADING AND OFFLOADING INTO EMTSHEZI HIGH
SCHOOL, INTO P29, NTABAMHLOPHE ROAD, OFFLOADING ONLY PASS SHAYAMOYA, NEWLANDS, LOCKSLOY, WEMBEZI INTO A MARTIN ROAD, HELLET ROAD, RICHMOND ROAD, CONNOR STREET AND TURN LEFT INTO ALEXANDRA STREET INTO THE TAXI RANK, OFFLOADING AND LOADING AND RETURN ALONG THE FORWARD ROUTE IN REVERSE.

ROM P29 INTO HARRY MILLER ROAD, SUBWAY ROAD, ALBERT STREET ALONG ALEXANDRA STREET, INTO THE TAXI RANK, OFFLOADING, LOADING AND RETURN.

2202EN2202EN00050210 - SOBABILI TO ESCOURT

FROM APPROVED TAXI RANK IN SOBABILI, INTO AND ALONG D1241, LEFT INTO P29 NTABAMHLOPHE ROAD LOADING AND OFFLOADING. PASS EMTSHEZI HIGH SCHOOL, SHAYAMOYA, NEWLANDS, LOCHSLOY, WEMBEZI INTO MARTIN ROAD, HELLET ROAD, RICHMOND ROAD, CONNOR STREET, TURN LEFT INTO ALEXANDRA STREET INTO THE TAXI RANK AND RETURN ALONG THE FORWARD ROUTE IN REVERSE.

ALTRERANTIVE ROUTE

FROM P29 INTO HARRY MILLER ROAD, SUBWAY ROAD, ALBERT STREET, PHILLIP STREET ALONG ALEXANDRA STREET INTO THE TAXI RANK AND RETURN.

SETTING DOWN AND PICKING UP PASSENGERS:

1.BACON FACTORY ROAD R103 INTO CONNOR STREET INTO ALEXANDRA

STREET INTO TAXI RANK.

2.NARROWTEX INTO LOSKOP ROAD.

3.MASONITE INTO BROOMCLIFFE ROAD.

4.MASONITE INTO BANK ROAD 5.MOSAIC INTO BANK ROAD.

12.17

2202EN2203BL10050215 - ESTCOURT TO ZWELISHA:
FROM APPROVED TAXI RANK IN ZWELITSHA LOCATION AND TURN LEFT INTO P29 NTABAMHLOPHE ROAD LOADING AND OFFLOADING ALONG THE
WAY. UP TO WEMBEZI, PROCEED ALONG P29, INTO MARTIN ROAD, HELLET ROAD, RICHMOND ROAD, CONNOR STREET ,TURN INTO ALEXANDRA STREET INTO TAXI RANK AND RETURN ALONG THE FORWARD ROUTE IN REVERSE.

12.18

KZPRERC2796246 - ESTCOURT TO KHWEZI
FROM APPROVED TAXI RANK IN ESTCOURT WITH PASSENGERS TURN RIGHT INTO ALEXANDRA STREET CROSSING ROBOTS TURN RIGHT PATERSON
STREET, LEFT INTO ALBERT STREET DROP/PICK ALONG LEFT LORNE STREET CROSSING THE BRIDGE DROP/PICK PROCEED, TURN LEFT KEMPS
ROAD, PROCEED STRAIGHT THEN RIGHT UNNAMED ROAD TO KHWEZI DROPPING OFF PASSENGERS AND PICKING UP PASSENGERS ALONG ROAD IN
REVERSE ROUTES TO ESTCOURT TAXI RANK.
ALTERNATIVE BACKWARD ROUTE:
FROM KHWEZI UNNMAED ROADS WITH PASSENGERS INTO LEFT KEMPS ROAD, TURN RIGHT R103 CROSSING THE BRIDGE BECOMES LORNE STREET
STRAIGHT TILL HARDING STREET LEFT ALBERT STREET RIGHT PHILIP STREET THEN RIGHT INTO APPROVED TAXI RANK IN ESTCOURT
DROPPING/PICKING PASSENGERS.



LGKZNG43-2023-JAN

**REGION: ALL** 

Application Number: APP0149206 1)

Applicant: VB SHEMBE 3) ID NO. 7004220333087

Association: ESTCOURT DISTRICT TAXI ASSOCIATION

Existing Licence Holder: NOT APPLICABLE 5)

**ID NO.** NOT APPLICABLE

Type of application: NEW OPERATING LICENCE 7)

Vehicle Type: MINIBUS 9)

Region: UTHUKELA 11)

8) **Operating Licence Number: NOTAVAILABLE** 

**Existing Licence Holder Address:** 

Gazette Number: LGKZNG43-2023-JAN

1 X 15 (SEATED) + 0 (STANDING) 10)

Applicant Address:

NOT APPLICABLE

.O BOX 483

**ESTCOURT** 

12.1 2202EK2202EN00050211 - WEMBEZI TO ESCOURT

> FROM APPROVED TAXI RANK IN WEMBEZI TO APPROVED TAXI RANK IN ESCOURT AND WEMBEZI RANK, INTO LONGHOMES, MAHHASHINI, KHWEZI, V. Q. DEPO, FIVE ROOM, NKWEZELA, TURN LEFT TO LOCKSLOY, NEWLANDS, LOADING AND OFFLOADING AND TURN INTO C SECTION LOADING AND OFFLOADING TURN RIGHT INTO P29 NTABAMHLOPHE ROAD INTO MARTIN ROAD, HELLET ROAD, CONNOR STREET AND TURN LEFT INTO ALEXANDRA STREET INTO TAXI RANK, OFFLOADING AND LOADING AND RETURN ALONG THE FORWARD ROUTE IN REVERSE.

2)

4)

6)

ALTERNATIVE ROUTE

FROM P29 NTABAMHLOPHE ROAD, INTO HARRY MILLER ROAD, SUBWAY ROAD, ALBERT STREET, PHILLIP STREET, AND TURN RIGHT INTO ALEXANDRA STREET INTO TAXI RANK. OFFLOADING, LOADING AND RETURN THE FORWARD ROUTE IN REVERSE.

SETTING DOWN AND PICKING UP PASSENGERS:

1. BACON FACTORY ROAD R103 INTO CONNOR STREET INTO ALEXANDRA STREET INTO TAXI RANK.

2. NARROWTEX INTO LOSKOP ROAD.
3. MASONITE INTO BROOMCLIFFE ROAD.
4. MASONITE INTO BANK ROAD.

5. MOSAIC INTO BANK ROAD.

2202EN2202DR10050199 - HLATHIKHULU TO MOOI RIVER 12.2

> FROM HLATHIKHULU TAXI RANK, INTO P169, PROCEED TO P1-7, INTO K. P. X. 0088 MOOI RIVER TAXI RANK AND RETURN ALONG THE FORWARD ROUTE IN REVERSE.

12.3 2202EN2202EN00050177 - CHARTER: FROM ESTCOURT TAXI RANK TO POINT WITHIN THE PROVINCE KZN ONLY. NO PICKING OR SETTING DOWN OF PASSENGERS EN ROUTE.

12.4

2202EN2202EN00050181 - CORNFIELDS TO ESCOURT FROM APPROVED TAXI RANK IN CORNFIELDS ALONG D489 LEFT INTO R74, LEFT INTO R103, INTO LORNE STREET, INTO HARDING STREET, INTO ALEXANDRA STREET TO APPROVED TAXI RANK IN ALEXANDRA STREET AND RETURN ALONG THE FORWARD ROUTE IN REVERSE (SUBJECT TO RESTRICTION NUMBER 5, PICKING UP AND SETTING DOWN ENROUTE).

ALTERNATIVE ROUTE

FROM APPROVED TAXI RANK IN FRERE, TURN RIGHT INTO R103, INTO LORNE STREET, INTO HARDING STREET, TURN INTO ALEXANDRA STREET INTO APPROVED TAXI RANK IN ALEXANDRA STREET AND RETURN ALONG FORWARD ROUTE IN REVERSE.
SETTING DOWN AND PICKING UP PASSENGERS.

1. BACON FACTORY ROAD R103 INTO CONNOR STREET INTO ALEXANDRA STREET INTO TAXI RANK. 2. NARROWTEX INTO LOSKOP ROAD.

3. MASONITE INTO BROOMCLIFFE ROAD. MASONITE INTO BANK ROAD.

5. MOSAIC INTO BANK ROAD.

12.5

2202EN2002EN20050182 - DUTCH GOODHOME - ESTCOURT
FROM APPROVED TAXI RANK IN D1246, DUTCH GOODHOME TURN RIGHT TO P29 LOADING TOWARDS ESCOURT PASS UMTSHEZI HIGH SCHOOL,
PROCEED ALONG P29 OFFLOADING, PASS SHAYAMOYA, NEWLANDS, LOCKSLOY, WEMBEZI TOWNSHIP ALONG P29 INTO MARTIN ROAD, HELLET
ROAD, RICHMOND ROAD, CONNOR STREET, TURN LEFT TO ALEXANDRA STREET INTO TAXI RANK OFFLOAD AND LOAD AND RETURN ALONG FORWARD ROUTE IN REVERSE.

ALTERNATIVE ROUTE

FROM P29 INTO HARRY MILLER ROAD, ALBERT STREET, INTO PHILLIP STREET AND ALONG ALEXANDRA STREET, INTO TAXI RANK.

2202EN2202EN00050183 - ESTCOURT TO MABHALONINI 12.6

FROM APPROVED TAXI RANK IN MABHALONINI, INTO AND ALONG R103, INTO DRUMMOND ROAD, LEFT INTO ALBERT STREET, RIGHT INTO PHILLIP STREET, INTO ALEXANDRA STREET, INTO ALEXANDRA STREET TAXI RANK AND RETURN ALONG THE FORWARD ROUTE IN REVERSE.

2202EN2202EN00050184 - ESIGODLWENI TO ESTCOURT 12.7

FROM APPROVED TAXI RANK IN ESIGODLWENI, INTO R17, INTO AND ALONG R103, INTO LORNE STREET, INTO HARDING STREET, INTO ALEXANDRA STREET, INTO ALEXANDRA TAXI RANK AND RETURN ALONG FORWARD ROUTE IN REVERSE.



LGKZNG43-2023-JAN

**REGION: ALL** 

### 12.8 2202EN2202EN00050198 - HLATHIKHULU TO ESCOURT

FROM APPROVED TAXI RANK IN HLATHIKHULU INTO C1326, INTO P391, ALONG D1240, PROCEED ALONG P28-9 VIA NHLALAKAHLE NTABAMHLOPHE POLICE STATION, TURN TO P29 LOADING ALONG THE ROUTE UP DUTCH GOODHOME, OFFLOADING ONLY ALONG P29 INTO MARTIN ROAD, HELLET ROAD, RICHMOND ROAD, CONNOR STREET, TURN LET INTO ALEXANDRA STREET INTO TAXI RANK ESCOURT AND RETURN ALONG FORWARD ROUTE IN REVERSE.

SROM APPROVED TAXI RANK IN HLATHIKHULU P170, INTO R103, INTO DRUMMOND ROAD, INTO ALBERT STREET INTO HARDING STREET, INTO ALEXANDRA STREET RANK ESCOURT, DIRECT AND RETURN

OTT.

HEROM APPROVED TAXI RANK IN HLATHIKHULU P171 INTO R103, INTO P29, HARRY MILLER ROAD, SUBWAY ROAD, ALBERT STREET, PHILLIP STREET, ALONG ALEXANDRA STREET INTO TAXI RANK ESCOURT AND RETURN.

FROM APPROVED TAXI RANK IN HLATHIKHULU INTO P28 JOIN P379, PASSING KWADLAMINI, KWANDABA, JOIN P29, PROCEED TO HARRY MILLER ROAD, SUBWAY ROAD, INTO ALBERT STREET, PHILLIP STREET, ALEXANDRA STREET, INTO TAXI RANK ESCOURT. OFFLOADING, LOADING AND RETURN.

SETTING DOWN AND PICKING UP PASSENGERS:

- 1. BACON FACTORY ROAD R103 INTO CONNOR STREET INTO ALEXANDRA STREET INTO TAXI RANK.
- 2. NARROWTEX INTO LOSKOP ROAD; 3. MASONITE INTO BROOMCLIFFE RO 4. MASONITE INTO BANK ROAD; AND
- MOSAIC INTO BANK ROAD.

### 12.9 2202EN2202EN00050200 - ESCOURT TO HOSPITAL.

FROM ALEXANDRA TAXI RANK RIGHT INTO HARDING STREET, LEFT INTO ALBERT STREET, RIGHT INTO DRUMMOND ROAD, INTO LORNE STREET (R103), TO HOSPITAL TAXI RANK AND RETURN ALONG R103, INTO LORNE STREET, INTO HARDING STREET, INTO ALEXANDRA STREET INTO THE TAXI RANK

OR

ESCOURT TAXI RANK INTO ALEXANDRA STREET, LEFT INTO HARDING STREET, INTO THE R103 AND PROCEED TO COLITA AND RETURN ALONG THE FORWARD ROUTE IN REVERSE.

#### 12.10 2202EN2202EN00050201 - ESCOURT HOSTEL TO ESCOURT

FROM ESCOURT TAXI RANK INTO ALEXANDRA STREET, RIGHT INTO HARDING STREET, LEFT INTO ALBERT STREET, INTO EXTENSION ROAD, INTO DRUMMOND ROAD, LEFT INTO LORNE STREET, INTO R103, LEFT INTO KEMPS ROAD AND PROCEED TO THE HOSTEL TAXI RANK AND RETURN ALONG THE FORWARD ROUTE IN REVERSE

### 12.11 2202EN2202EN00050203 - ESTCOURT TO KWA-DLAMINI

PROM APPROVED TAXI RANK IN KWA-DLAMINI INTO P379 LOADING AND OFFLOADING INTO EMTSHEZI HIGH SCHOOL AND TURN RIGHT INTO P29 NTABAMHLOPHE ROAD, OFFLOADING ONLY, PASS SHAYAMOYA, NEWLANDS, LOCKSLOY AND WEMBEZI, INTO MARTIN ROAD, HELLET ROAD, RICHMOND ROAD, CONNOR STREET, TURN LEFT INTO ALEXANDRA STREET INTO TAXI RANK AND RETURN THE FORWARD ROUTE IN REVERSE.

FROM P29 INTO HARRY MILLER ROAD, SUBWAY ROAD, ALBERT STREET, PHILLIP STREET, ALONG ALEXANDRA STREET INTO TAXI RANK OFFI OADING I OADING AND RETURN

P29 INTO HARRY MILLER ROAD, SUBWAY ROAD, ALBERT STREET, PHILLIP STREET, ALONG ALEXANDRA STREET INTO TAXI RANK OFFLOADING, LOADING AND RETURN.

### 2202EN2202EN00050204 - MHUBHENI TO ESTCOURT 12.12

FROM MHUBHENI TAXI RANK INTO D1381 LOADING AND OFFLOADING ALONG THE WAY. PASS GREYSTONE, HILTON FARM, WEMBEZI OFFLOADING FROM WINDSHEN TAXI RAIN INTO 1733 LACODING AND OFFLOADING ALONG THE WAT. FASS GRETSTONE, RILTON FARM, WEMBEZTOFFLOADING AND TURN RIGHT INTO P29 NTABAMHLOPHE ROAD, OFFLOADING, INTO MARTIN ROAD, HELLET ROAD, RICHMOND ROAD, CONNOR STREET, AND TURN LEFT INTO ALEXANDRA STREET INTO TAXI RANK AND RETURN ALONG THE FORWARD ROUTE IN REVERSE. FROM MHUBHENI ALONG P17, DALTON, LOADING AND OFFLOADING ALONG THE WAY, PASS GREYSTONE, BLUE HAZE, INTO P29 NTABAMHLOPHE ROAD, INTO MARTIN ROAD, HELLET ROAD, CONNOR STREET, AND TURN LEFT INTO ALEXANDRA STREET, INTO TAXI RANK, OFFLOADING, LOADING

FROM P29 INTO HARRY MILLER ROAD, RIGHT INTO SUBWAY ROAD, RIGHT INTO ALBERT STREET, LEFT INTO PHILLIP STREET, INTO ALEXANDRA STREET, INTO THE TAXI RANK AND RETURN.

FROM P29, INTO HARY MILLER ROAD, INTO SUBWAY ROAD, INTO ALBERT STREET INTO PHILLIPS STREET INTO ALEXANDRA STREET INTO TAXI RANK

### 12.13 2202EN2202EN00050205 - MDWEBU TO ESCOURT

FROM APPROVED TAXI RANK IN NDWEBU INTO AND ALONG D1382, LEFT INTO P29, PASS EMTSHEZI HIGH SCHOOL, SHAYAMOYA, NEWLANDS, LOCHSLOY, WEMBEZI, INTO MARTIN ROAD, HELLET ROAD, RICHMOND ROAD, CONNOR STREET, LEFT INTO ALEXANDRA STREET, INTO TAXI RANK AND RETURN ALONG THE FORWARD IN REVERSE.

### 12.14 2202EN2202EN00050206 - PHAPHAKHULU TO ESCOURT

FROM APPROVED TAXI RANK IN PHAPHAKHULU, INTO SAGITTARIUS AVENUE, PHAPHAKHULU INTO R74, WEENEN ROAD AND LEFT TO ESIGODLWENI, LOADING AND OFFLOADING AND TURN RIGHT INTO R74, INTO R103, INTO LORNE STREET, INTO HARDING STREET AND TURN RIGHT INTO ALEXANDRA STREET INTO THE TAXI RANK, OFFLOADING, LOADING AND RETURN ALONG THE FORWARD ROUTE IN REVERSE.



LGKZNG43-2023-JAN

**REGION: ALL** 

### 2202EN2202EN00050207 - SHAYAMOYA TO ESCOURT. 12.15

FROM APPROVED TAXI RANK IN KWA-XABA STORE, INTO BOSHI, INTO SHAYAMOYA A, INTO SHAYAMOYA B , RIGHT INTO P29, NTABAMHLOPHE ROAD, LOADING AND OFFLOADING, PASS SHAYAMOYA, NEWLANDS, LOCHSLOY, WEMBEZI, OFFLOADING ONLY, INTO MARTIN ROAD, INTO HELLET ROAD, RICHMOND ROAD, CONNOR STREET, INTO ALEXANDRA STREET INTO THE TAXI RANK. OFFLOADING, LOADING AND RETURN ALONG THE FORWARD ROUTE IN REVERSE.

FROM P29 INTO HARRY MILLER ROAD, SUBWAY ROAD, ALBERT STREET, ALONG ALEXANDRA STREET INTO THE TAXI RANK AND RETURN ALONG THE FORWARD ROUTE IN REVERSE.

SETTING DOWN AND PICKING UP PASSENGERS:

1.BACON FACTORY ROAD R103 INTO CONNOR STREET INTO ALEXANDRA STREET INTO TAXI RANK.

2.NARROWTEX INTO LOSKOP ROAD.

3.MASONITE INTO BROOMCLIFFE ROAD.

4.MASONITE INTO BANK ROAD. 5.MOSAIC INTO BANK ROAD.

#### 12.16 2202EN2202EN00050208 - ESTCOURT TO ESTCOURT

ZZOZENIZZOZENOU030208 - ESTOUGHT TO ESTOUGHT TO ESTOUGHT TO FROM APPROVED TAXI RANK IN MYUNDLWENI KWANDABA, MHLUNGWINI SCHOOL, A 1416, LOADING AND OFFLOADING INTO EMTSHEZI HIGH SCHOOL, INTO P29, NTABAMHLOPHE ROAD, OFFLOADING ONLY PASS SHAYAMOYA, NEWLANDS, LOCKSLOY, WEMBEZI INTO A MARTIN ROAD, HELLET ROAD, RICHMOND ROAD, CONNOR STREET AND TURN LEFT INTO ALEXANDRA STREET INTO THE TAXI RANK, OFFLOADING AND LOADING AND RETURN ALONG THE FORWARD ROUTE IN REVERSE

### ALTERNATIVE

INTO HARRY MILLER ROAD, SUBWAY ROAD, ALBERT STREET ALONG ALEXANDRA STREET, INTO THE TAXI RANK, OFFLOADING, LOADING FROM P29 INT AND RETURN.

#### 12.17 2202EN2202EN00050210 - SOBABILI TO ESCOURT

FROM APPROVED TAXI RANK IN SOBABILI, INTO AND ALONG D1241, LEFT INTO P29 NTABAMHLOPHE ROAD LOADING AND OFFLOADING. PASS EMTSHEZI HIGH SCHOOL, SHAYAMOYA, NEWLANDS, LOCHSLOY, WEMBEZI INTO MARTIN ROAD, HELLET ROAD, RICHMOND ROAD, CONNOR STREET, TURN LEFT INTO ALEXANDRA STREET INTO THE TAXI RANK AND RETURN ALONG THE FORWARD ROUTE IN REVERSE

### ALTRERANTIVE ROUTE

FROM P29 INTO HARRY MILLER ROAD, SUBWAY ROAD, ALBERT STREET, PHILLIP STREET ALONG ALEXANDRA STREET INTO THE TAXI RANK AND RETURN

SETTING DOWN AND PICKING UP PASSENGERS:

1.BACON FACTORY ROAD R103 INTO CONNOR STREET INTO ALEXANDRA

STREET INTO TAXI RANK.

2.NARROWTEX INTO LOSKOP ROAD.

3.MASONITE INTO BROOMCLIFFE ROAD.

4 MASONITE INTO BANK BOAD

5.MOSAIC INTO BANK ROAD.

### 2202EN2203BL10050215 - ESTCOURT TO ZWELISHA: 12.18

FROM APPROVED TAXI RANK IN ZWELITSHA LOCATION AND TURN LEFT INTO P29 NTABAMHLOPHE ROAD LOADING AND OFFLOADING ALONG THE WAY. UP TO WEMBEZI, PROCEED ALONG P29, INTO MARTIN ROAD, HELLET ROAD, RICHMOND ROAD, CONNOR STREET, TURN INTO ALEXANDRA STREET INTO TAXI RANK AND RETURN ALONG THE FORWARD ROUTE IN REVERSE.

# 12.19

KZPRERC2796246 - ESTCOURT TO KHWEZI FROM APPROVED TAXI RANK IN ESTCOURT WITH PASSENGERS TURN RIGHT INTO ALEXANDRA STREET CROSSING ROBOTS TURN RIGHT PATERSON STREET, LEFT INTO ALBERT STREET DROP/PICK ALONG LEFT LORNE STREET CROSSING THE BRIDGE DROP/PICK PROCEED, TURN LEFT KEMPS ROAD, PROCEED STRAIGHT THEN RIGHT UNNAMED ROAD TO KHWEZI DROPPING OFF PASSENGERS AND PICKING UP PASSENGERS ALONG ROAD IN REVERSE ROUTES TO ESTCOURT TAXI RANK. ALTERNATIVE BACKWARD ROUTE:

ARCHIVATIVE DOCUMENT TO THE PASSENGERS INTO LEFT KEMPS ROAD, TURN RIGHT R103 CROSSING THE BRIDGE BECOMES LORNE STREET STRAIGHT TILL HARDING STREET LEFT ALBERT STREET RIGHT PHILIP STREET THEN RIGHT INTO APPROVED TAXI RANK IN ESTCOURT DROPPING/PICKING PASSENGERS.



LGKZNG43-2023-JAN

**REGION: ALL** 

Application Number: APP0149208 1)

3) Applicant: WS MABELE

ID NO. 7603115713087

Association: ESTCOURT DISTRICT TAXI ASSOCIATION

Existing Licence Holder: NOT APPLICABLE 5)

**ID NO.** NOT APPLICABLE

Type of application: NEW OPERATING LICENCE 7)

Vehicle Type: MINIBUS 9)

Region: UTHUKELA 11)

Gazette Number: LGKZNG43-2023-JAN 2)

4) Applicant Address: . ப் BOX 618 **ESTCOURT** 

**Existing Licence Holder Address:** 6) NOT APPLICABLE

8) **Operating Licence Number: NOTAVAILABLE** 

1 X 15 (SEATED) + 0 (STANDING) 10)

12.1 2202EK2202EN00050211 - WEMBEZI TO ESCOURT

> FROM APPROVED TAXI RANK IN WEMBEZI TO APPROVED TAXI RANK IN ESCOURT AND WEMBEZI RANK, INTO LONGHOMES, MAHHASHINI, KHWEZI, V. Q. DEPO, FIVE ROOM, NKWEZELA, TURN LEFT TO LOCKSLOY, NEWLANDS, LOADING AND OFFLOADING AND TURN INTO C SECTION LOADING AND OFFLOADING TURN RIGHT INTO P29 NTABAMHLOPHE ROAD INTO MARTIN ROAD, HELLET ROAD, CONNOR STREET AND TURN LEFT INTO ALEXANDRA STREET INTO TAXI RANK, OFFLOADING AND LOADING AND RETURN ALONG THE FORWARD ROUTE IN REVERSE.

ALTERNATIVE ROUTE

FROM P29 NTABAMHLOPHE ROAD, INTO HARRY MILLER ROAD, SUBWAY ROAD, ALBERT STREET, PHILLIP STREET, AND TURN RIGHT INTO ALEXANDRA STREET INTO TAXI RANK. OFFLOADING, LOADING AND RETURN THE FORWARD ROUTE IN REVERSE.

SETTING DOWN AND PICKING UP PASSENGERS:

1. BACON FACTORY ROAD R103 INTO CONNOR STREET INTO ALEXANDRA STREET INTO TAXI RANK.

- 2. NARROWTEX INTO LOSKOP ROAD.
  3. MASONITE INTO BROOMCLIFFE ROAD.
  4. MASONITE INTO BANK ROAD.

- 5. MOSAIC INTO BANK ROAD.

2202EN2202DR10050199 - HLATHIKHULU TO MOOI RIVER 12.2

> FROM HLATHIKHULU TAXI RANK, INTO P169, PROCEED TO P1-7, INTO K. P. X. 0088 MOOI RIVER TAXI RANK AND RETURN ALONG THE FORWARD ROUTE IN REVERSE.

12.3 2202EN2202EN00050177 - CHARTER: FROM ESTCOURT TAXI RANK TO POINT WITHIN THE PROVINCE KZN ONLY. NO PICKING OR SETTING DOWN OF PASSENGERS EN ROUTE.

12.4

2202EN2202EN00050181 - CORNFIELDS TO ESCOURT FROM APPROVED TAXI RANK IN CORNFIELDS ALONG D489 LEFT INTO R74, LEFT INTO R103, INTO LORNE STREET, INTO HARDING STREET, INTO ALEXANDRA STREET TO APPROVED TAXI RANK IN ALEXANDRA STREET AND RETURN ALONG THE FORWARD ROUTE IN REVERSE (SUBJECT TO RESTRICTION NUMBER 5, PICKING UP AND SETTING DOWN ENROUTE).

ALTERNATIVE ROUTE

FROM APPROVED TAXI RANK IN FRERE, TURN RIGHT INTO R103, INTO LORNE STREET, INTO HARDING STREET, TURN INTO ALEXANDRA STREET INTO APPROVED TAXI RANK IN ALEXANDRA STREET AND RETURN ALONG FORWARD ROUTE IN REVERSE.
SETTING DOWN AND PICKING UP PASSENGERS.

- 1. BACON FACTORY ROAD R103 INTO CONNOR STREET INTO ALEXANDRA STREET INTO TAXI RANK. 2. NARROWTEX INTO LOSKOP ROAD.
- 3. MASONITE INTO BROOMCLIFFE ROAD.
- MASONITE INTO BANK ROAD. 5. MOSAIC INTO BANK ROAD.

12.5

2202EN2022EN20050182 - DUTCH GOODHOME - ESTCOURT
FROM APPROVED TAXI RANK IN D1246, DUTCH GOODHOME TURN RIGHT TO P29 LOADING TOWARDS ESCOURT PASS UMTSHEZI HIGH SCHOOL,
PROCEED ALONG P29 OFFLOADING, PASS SHAYAMOYA, NEWLANDS, LOCKSLOY, WEMBEZI TOWNSHIP ALONG P29 INTO MARTIN ROAD, HELLET
ROAD, RICHMOND ROAD, CONNOR STREET, TURN LEFT TO ALEXANDRA STREET INTO TAXI RANK OFFLOAD AND LOAD AND RETURN ALONG FORWARD ROUTE IN REVERSE.

ALTERNATIVE ROUTE

FROM P29 INTO HARRY MILLER ROAD, ALBERT STREET, INTO PHILLIP STREET AND ALONG ALEXANDRA STREET, INTO TAXI RANK.

2202EN2202EN00050183 - ESTCOURT TO MABHALONINI 12.6

FROM APPROVED TAXI RANK IN MABHALONINI, INTO AND ALONG R103, INTO DRUMMOND ROAD, LEFT INTO ALBERT STREET, RIGHT INTO PHILLIP STREET, INTO ALEXANDRA STREET, INTO ALEXANDRA STREET TAXI RANK AND RETURN ALONG THE FORWARD ROUTE IN REVERSE.

2202EN2202EN00050184 - ESIGODLWENI TO ESTCOURT 12.7

FROM APPROVED TAXI RANK IN ESIGODLWENI, INTO R17, INTO AND ALONG R103, INTO LORNE STREET, INTO HARDING STREET, INTO ALEXANDRA STREET, INTO ALEXANDRA TAXI RANK AND RETURN ALONG FORWARD ROUTE IN REVERSE.



LGKZNG43-2023-JAN

**REGION: ALL** 

### 12.8 2202EN2202EN00050198 - HLATHIKHULU TO ESCOURT

FROM APPROVED TAXI RANK IN HLATHIKHULU INTO C1326, INTO P391, ALONG D1240, PROCEED ALONG P28-9 VIA NHLALAKAHLE NTABAMHLOPHE POLICE STATION, TURN TO P29 LOADING ALONG THE ROUTE UP DUTCH GOODHOME, OFFLOADING ONLY ALONG P29 INTO MARTIN ROAD, HELLET ROAD, RICHMOND ROAD, CONNOR STREET, TURN LET INTO ALEXANDRA STREET INTO TAXI RANK ESCOURT AND RETURN ALONG FORWARD ROUTE IN REVERSE.

SROM APPROVED TAXI RANK IN HLATHIKHULU P170, INTO R103, INTO DRUMMOND ROAD, INTO ALBERT STREET INTO HARDING STREET, INTO ALEXANDRA STREET RANK ESCOURT, DIRECT AND RETURN

ONION TROM APPROVED TAXI RANK IN HLATHIKHULU P171 INTO R103, INTO P29, HARRY MILLER ROAD, SUBWAY ROAD, ALBERT STREET, PHILLIP STREET, ALONG ALEXANDRA STREET INTO TAXI RANK ESCOURT AND RETURN.

FROM APPROVED TAXI RANK IN HLATHIKHULU INTO P28 JOIN P379, PASSING KWADLAMINI, KWANDABA, JOIN P29, PROCEED TO HARRY MILLER ROAD, SUBWAY ROAD, INTO ALBERT STREET, PHILLIP STREET, ALEXANDRA STREET, INTO TAXI RANK ESCOURT. OFFLOADING, LOADING AND RETURN.

SETTING DOWN AND PICKING UP PASSENGERS:

- 1. BACON FACTORY ROAD R103 INTO CONNOR STREET INTO ALEXANDRA STREET INTO TAXI RANK.
- 2. NARROWTEX INTO LOSKOP ROAD; 3. MASONITE INTO BROOMCLIFFE ROAD; 4. MASONITE INTO BANK ROAD; AND
- MOSAIC INTO BANK ROAD.

### 12.9 2202EN2202EN00050201 - ESCOURT HOSTEL TO ESCOURT

FROM ESCOURT TAXI RANK INTO ALEXANDRA STREET, RIGHT INTO HARDING STREET, LEFT INTO ALBERT STREET, INTO EXTENSION ROAD, INTO DRUMMOND ROAD, LEFT INTO LORNE STREET, INTO R103, LEFT INTO KEMPS ROAD AND PROCEED TO THE HOSTEL TAXI RANK AND RETURN ALONG THE FORWARD ROUTE IN REVERSE

### 12.10

2202EN2202EN00050203 - ESTCOURT TO KWA-DLAMINI FROM APPROVED TAXI RANK IN KWA-DLAMINI INTO P379 LOADING AND OFFLOADING INTO EMTSHEZI HIGH SCHOOL AND TURN RIGHT INTO P29 NTABAMHLOPHE ROAD, OFFLOADING ONLY, PASS SHAYAMOYA, NEWLANDS, LOCKSLOY AND WEMBEZI, INTO MARTIN ROAD, HELLET ROAD, RICHMOND ROAD, CONNOR STREET, TURN LEFT INTO ALEXANDRA STREET INTO TAXI RANK AND RETURN THE FORWARD ROUTE IN REVERSE.

FROM P29 INTO HARRY MILLER ROAD, SUBWAY ROAD, ALBERT STREET, PHILLIP STREET, ALONG ALEXANDRA STREET INTO TAXI RANK OFFLOADING, LOADING AND RETURN.

FROM P29 INTO HARRY MILLER ROAD, SUBWAY ROAD, ALBERT STREET, PHILLIP STREET, ALONG ALEXANDRA STREET INTO TAXI RANK OFFLOADING, LOADING AND RETURN.

### 2202EN2202EN00050204 - MHUBHENLTO ESTCOURT 12.11

2202EN2202EN00050204 - MHUBHENI TO ESTCOURT
FROM MHUBHENI TAXI RANK INTO D1381 LOADING AND OFFLOADING ALONG THE WAY. PASS GREYSTONE, HILTON FARM, WEMBEZI OFFLOADING
AND TURN RIGHT INTO P29 NTABAMHLOPHE ROAD, OFFLOADING, INTO MARTIN ROAD, HELLET ROAD, RICHMOND ROAD, CONNOR STREET, AND
TURN LEFT INTO ALEXANDRA STREET INTO TAXI RANK AND RETURN ALONG THE FORWARD ROUTE IN REVERSE.
FROM MHUBHENI ALONG P17, DALTON, LOADING AND OFFLOADING ALONG THE WAY, PASS GREYSTONE, BLUE HAZE, INTO P29 NTABAMHLOPHE

ROAD, INTO MARTIN ROAD, HELLET ROAD, CONNOR STREET, AND TURN LEFT INTO ALEXANDRA STREET, INTO TAXI RANK, OFFLOADING, LOADING AND RETURN

FROM P29 INTO HARRY MILLER ROAD, RIGHT INTO SUBWAY ROAD, RIGHT INTO ALBERT STREET, LEFT INTO PHILLIP STREET, INTO ALEXANDRA STREET, INTO THE TAXI RANK AND RETURN.

FROM P29. INTO HARY MILLER ROAD, INTO SUBWAY ROAD,INTO ALBERT STREET INTO PHILLIPS STREET INTO ALEXANDRA STREET INTO TAXI RANK AND RETURN

### 12.12 2202EN2202EN00050205 - MDWEBU TO ESCOURT

FROM APPROVED TAXI RANK IN NDWEBU INTO AND ALONG D1382, LEFT INTO P29, PASS EMTSHEZI HIGH SCHOOL, SHAYAMOYA, NEWLANDS, LOCHSLOY, WEMBEZI, INTO MARTIN ROAD, HELLET ROAD, RICHMOND ROAD, CONNOR STREET, LEFT INTO ALEXANDRA STREET, INTO TAXI RANK AND RETURN ALONG THE FORWARD IN REVERSE

### 12.13 2202EN2202EN00050206 - PHAPHAKHULU TO ESCOURT

FROM APPROVED TAXI RANK IN PHAPHAKHULU INTO SAGITTARIUS AVENUE. PHAPHAKHULUINTO R74. WEENEN ROAD AND LEET TO ESIGODI WENI LOADING AND OFFLOADING AND TURN RIGHT INTO R74, INTO R103, INTO LORNE STREET, INTO HARDING STREET AND TURN RIGHT INTO ALEXANDRA STREET INTO THE TAXI RANK, OFFLOADING, LOADING AND RETURN ALONG THE FORWARD ROUTE IN REVERSE.

### 12.14 2202EN2202EN00050207 - SHAYAMOYA TO ESCOURT

FROM APPROVED TAXI RANK IN KWA-XABA STORE, INTO BOSHI, INTO SHAYAMOYA A, INTO SHAYAMOYA B, RIGHT INTO P29, NTABAMHLOPHE ROAD, LOADING AND OFFLOADING, PASS SHAYAMOYA, NEWLANDS, LOCHSLOY, WEMBEZI, OFFLOADING ONLY, INTO MELLET ROAD, RICHMOND ROAD, CONNOR STREET, INTO ALEXANDRA STREET INTO THE TAXI RANK. OFFLOADING, LOADING AND RETURN ALONG THE FORWARD ROUTE IN REVERSE.

# ALTERNATIVE ROUTE

FROM P29 INTO HARRY MILLER ROAD, SUBWAY ROAD, ALBERT STREET, ALONG ALEXANDRA STREET INTO THE TAXI RANK AND RETURN ALONG THE FORWARD ROUTE IN REVERSE.

# SETTING DOWN AND PICKING UP PASSENGERS:

1.BACON FACTORY ROAD R103 INTO CONNOR STREET INTO ALEXANDRA

STREET INTO TAXI RANK.

2.NARROWTEX INTO LOSKOP ROAD.

3.MASONITE INTO BROOMCLIFFE ROAD.

4 MASONITE INTO BANK BOAD

5.MOSAIC INTO BANK ROAD



LGKZNG43-2023-JAN

**REGION: ALL** 

12.15

2202EN2202EN00050208 - ESTCOURT TO ESTCOURT
FROM APPROVED TAXI RANK IN MVUNDLWENI KWANDABA, MHLUNGWINI SCHOOL, A 1416, LOADING AND OFFLOADING INTO EMTSHEZI HIGH
SCHOOL, INTO P29, NTABAMHLOPHE ROAD, OFFLOADING ONLY PASS SHAYAMOYA, NEWLANDS, LOCKSLOY, WEMBEZI INTO A MARTIN ROAD, HELLET ROAD, RICHMOND ROAD, CONNOR STREET AND TURN LEFT INTO ALEXANDRA STREET INTO THE TAXI RANK, OFFLOADING AND LOADING AND RETURN ALONG THE FORWARD ROUTE IN REVERSE.

ROM P29 INTO HARRY MILLER ROAD, SUBWAY ROAD, ALBERT STREET ALONG ALEXANDRA STREET, INTO THE TAXI RANK, OFFLOADING, LOADING AND RETURN.

2202EN2202EN00050210 - SOBABILI TO ESCOURT

FROM APPROVED TAXI RANK IN SOBABILI, INTO AND ALONG D1241, LEFT INTO P29 NTABAMHLOPHE ROAD LOADING AND OFFLOADING. PASS EMTSHEZI HIGH SCHOOL, SHAYAMOYA, NEWLANDS, LOCHSLOY, WEMBEZI INTO MARTIN ROAD, HELLET ROAD, RICHMOND ROAD, CONNOR STREET, TURN LEFT INTO ALEXANDRA STREET INTO THE TAXI RANK AND RETURN ALONG THE FORWARD ROUTE IN REVERSE.

ALTRERANTIVE ROUTE

FROM P29 INTO HARRY MILLER ROAD, SUBWAY ROAD, ALBERT STREET, PHILLIP STREET ALONG ALEXANDRA STREET INTO THE TAXI RANK AND RETURN.

SETTING DOWN AND PICKING UP PASSENGERS:

1.BACON FACTORY ROAD R103 INTO CONNOR STREET INTO ALEXANDRA

STREET INTO TAXI RANK.

2.NARROWTEX INTO LOSKOP ROAD.

3.MASONITE INTO BROOMCLIFFE ROAD.

4.MASONITE INTO BANK ROAD 5.MOSAIC INTO BANK ROAD.

12.17

2202EN2203BL10050215 - ESTCOURT TO ZWELISHA:
FROM APPROVED TAXI RANK IN ZWELITSHA LOCATION AND TURN LEFT INTO P29 NTABAMHLOPHE ROAD LOADING AND OFFLOADING ALONG THE
WAY. UP TO WEMBEZI, PROCEED ALONG P29, INTO MARTIN ROAD, HELLET ROAD, RICHMOND ROAD, CONNOR STREET ,TURN INTO ALEXANDRA STREET INTO TAXI RANK AND RETURN ALONG THE FORWARD ROUTE IN REVERSE.

12.18

KZPRERC2796246 - ESTCOURT TO KHWEZI
FROM APPROVED TAXI RANK IN ESTCOURT WITH PASSENGERS TURN RIGHT INTO ALEXANDRA STREET CROSSING ROBOTS TURN RIGHT PATERSON
STREET, LEFT INTO ALBERT STREET DROP/PICK ALONG LEFT LORNE STREET CROSSING THE BRIDGE DROP/PICK PROCEED, TURN LEFT KEMPS
ROAD, PROCEED STRAIGHT THEN RIGHT UNNAMED ROAD TO KHWEZI DROPPING OFF PASSENGERS AND PICKING UP PASSENGERS ALONG ROAD IN
REVERSE ROUTES TO ESTCOURT TAXI RANK.
ALTERNATIVE BACKWARD ROUTE:
FROM KHWEZI UNNMAED ROADS WITH PASSENGERS INTO LEFT KEMPS ROAD, TURN RIGHT R103 CROSSING THE BRIDGE BECOMES LORNE STREET
STRAIGHT TILL HARDING STREET LEFT ALBERT STREET RIGHT PHILIP STREET THEN RIGHT INTO APPROVED TAXI RANK IN ESTCOURT
DROPPING/PICKING PASSENGERS.



LGKZNG43-2023-JAN

**REGION: ALL** 

3) Applicant: MP MFEKA

ID NO. 8603275460080 Association: KWAMBONAMBI LOCAL & LONG D. TAXI ASS.

Existing Licence Holder: NOT APPLICABLE 5)

**ID NO. NOT APPLICABLE** 

2) Gazette Number: LGKZNG43-2023-JAN

4) **Applicant Address:** O BOX 323 RICAHRDS BAY

**Existing Licence Holder Address:** NOT APPLICABLE 6)

Type of application: NEW OPERATING LICENCE 7)

Vehicle Type: MINIBUS 9) Region: KING CETSHWAYO 11)

Operating Licence Number: NOTAVAILABLE 8)

1 X 13 (SEATED) + 0 (STANDING) 10)

12.1 2207UV22074410055893 - KWAMBONAMBI TO MTUBATUBA

> FROM KWAMBONAMBI TAXI RANK IN REGIA STREET AT KWAMBONAMBI, GO DOWN THE ROAD (REGIA STREET), TURN RIGHT INTO P232, GO DOWN THE ROAD, TURN LEFT INTO N2 FREEWAY, PASS PENICUICK, TEZA, SAFARI, KWAMSANI.

FROM KWAMBONAMBI TAXI RANK IN REGIA STREET AT KWAMBONAMBI, GO DOWN THE ROAD (REGIA STREET), TURN RIGHT INTO P232, GO DOWN THE ROAD, TURN LEFT ONTO N2 FREEWAY, PASS PENICUICK, TEZA, SAFARI, KWAMSANI, TURN RIGHT INTO R618, RIGHT INTO THE PLATZA RANK, OFFLOAD AND RETURN WITHOUT PASSENGERS.

12.2 2207UV2207UV00055891 - SOKHULU TO KWAMBONAMBI

FROM SOKHULU TAXI RANK, GO DOWN MAPHELANE ROAD, PASS CASOLINE SAW MILL, PASS MALANGA PAN, PASS QEDUSIZI BOTTLE STORE, GO ACROSS N2 FREEWAY, GO UP P232 ROAD, TURN LEFT TO REGIA STREET, GO DOWN THE ROAD TO KWAMBONAMBI TAXI RANK.

12.3 2207UV2207W310055890 - KWAMBONAMBI TO RICHARDS BAY

> FROM KWAMBONAMBI TAXI RANK IN REGIA STREET AT KWAMBONAMBI, GO DOWN THE ROAD (REGIA STREET), TURN RIGHT TO P232, GO DOWN TURN LEFT TO N2 FREEWAY, GO DOWN PASS MPOSA, PASS ENSELENI, TURN LEFT TO D249, GO UP THE ROAD TURNING LEFT TO KRUGERRAND ROAD, GO DOWN TO CBD TAXI RANK AT RICHARDS BAY, OFFLOAD AND RETURN WITH PASSENGERS

2207UV2209Q910055894 - KWAMBONAMBI TO NHLABANE RESERVE 12.4

FROM KWAMBONAMBI TAXI RANK IN REGIA STREET, GO DOWN THE ROAD (REGIA STREET), TURN RIGHT INTO P232, GO DOWN, TURN LEFT ONTO N2 FREEWAY, TURN RIGHT INTO TANER ROAD, GO DOWN TO B-RANK, OFFLOAD AND RETURN WITHOUT PASSENGERS.



LGKZNG43-2023-JAN

**REGION: ALL** 

Gazette Number: LGKZNG43-2023-JAN

**Operating Licence Number: NOTAVAILABLE** 

**Existing Licence Holder Address:** 

1 X 15 (SEATED) + 0 (STANDING)

Applicant Address:

NOT APPLICABLE

. ப் BOX 618

**ESTCOURT** 

Application Number: APP0149212 1)

3) Applicant: WS MABELE ID NO. 7603115713087

Association: ESTCOURT DISTRICT TAXI ASSOCIATION

Existing Licence Holder: NOT APPLICABLE 5) **ID NO.** NOT APPLICABLE

Type of application: NEW OPERATING LICENCE 7)

12.1 2202EK2202EN00050211 - WEMBEZI TO ESCOURT

Vehicle Type: MINIBUS 9) Region: UTHUKELA 11)

> FROM APPROVED TAXI RANK IN WEMBEZI TO APPROVED TAXI RANK IN ESCOURT AND WEMBEZI RANK, INTO LONGHOMES, MAHHASHINI, KHWEZI, V. Q. DEPO, FIVE ROOM, NKWEZELA, TURN LEFT TO LOCKSLOY, NEWLANDS, LOADING AND OFFLOADING AND TURN INTO C SECTION LOADING AND OFFLOADING TURN RIGHT INTO P29 NTABAMHLOPHE ROAD INTO MARTIN ROAD, HELLET ROAD, CONNOR STREET AND TURN LEFT INTO ALEXANDRA STREET INTO TAXI RANK, OFFLOADING AND LOADING AND RETURN ALONG THE FORWARD ROUTE IN REVERSE.

2)

4)

6)

8)

10)

ALTERNATIVE ROUTE

FROM P29 NTABAMHLOPHE ROAD, INTO HARRY MILLER ROAD, SUBWAY ROAD, ALBERT STREET, PHILLIP STREET, AND TURN RIGHT INTO ALEXANDRA STREET INTO TAXI RANK. OFFLOADING, LOADING AND RETURN THE FORWARD ROUTE IN REVERSE.

SETTING DOWN AND PICKING UP PASSENGERS:

1. BACON FACTORY ROAD R103 INTO CONNOR STREET INTO ALEXANDRA STREET INTO TAXI RANK.

- 2. NARROWTEX INTO LOSKOP ROAD.
  3. MASONITE INTO BROOMCLIFFE ROAD.
  4. MASONITE INTO BANK ROAD.

- 5. MOSAIC INTO BANK ROAD.

2202EN2202DR10050199 - HLATHIKHULU TO MOOI RIVER 12.2

> FROM HLATHIKHULU TAXI RANK, INTO P169, PROCEED TO P1-7, INTO K. P. X. 0088 MOOI RIVER TAXI RANK AND RETURN ALONG THE FORWARD ROUTE IN REVERSE.

12.3 2202EN2202EN00050177 - CHARTER: FROM ESTCOURT TAXI RANK TO POINT WITHIN THE PROVINCE KZN ONLY. NO PICKING OR SETTING DOWN OF PASSENGERS EN ROUTE.

12.4

2202EN2202EN00050181 - CORNFIELDS TO ESCOURT FROM APPROVED TAXI RANK IN CORNFIELDS ALONG D489 LEFT INTO R74, LEFT INTO R103, INTO LORNE STREET, INTO HARDING STREET, INTO ALEXANDRA STREET TO APPROVED TAXI RANK IN ALEXANDRA STREET AND RETURN ALONG THE FORWARD ROUTE IN REVERSE (SUBJECT TO RESTRICTION NUMBER 5, PICKING UP AND SETTING DOWN ENROUTE).

ALTERNATIVE ROUTE

FROM APPROVED TAXI RANK IN FRERE, TURN RIGHT INTO R103, INTO LORNE STREET, INTO HARDING STREET, TURN INTO ALEXANDRA STREET INTO APPROVED TAXI RANK IN ALEXANDRA STREET AND RETURN ALONG FORWARD ROUTE IN REVERSE.
SETTING DOWN AND PICKING UP PASSENGERS.

- 1. BACON FACTORY ROAD R103 INTO CONNOR STREET INTO ALEXANDRA STREET INTO TAXI RANK. 2. NARROWTEX INTO LOSKOP ROAD.
- 3. MASONITE INTO BROOMCLIFFE ROAD.
- MASONITE INTO BANK ROAD. 5. MOSAIC INTO BANK ROAD.

12.5

2202EN2202EN00050182 - DUTCH GOODHOME - ESTCOURT
FROM APPROVED TAXI RANK IN D1246, DUTCH GOODHOME TURN RIGHT TO P29 LOADING TOWARDS ESCOURT PASS UMTSHEZI HIGH SCHOOL,
PROCEED ALONG P29 OFFLOADING, PASS SHAYAMOYA, NEWLANDS, LOCKSLOY, WEMBEZI TOWNSHIP ALONG P29 INTO MARTIN ROAD, HELLET
ROAD, RICHMOND ROAD, CONNOR STREET, TURN LEFT TO ALEXANDRA STREET INTO TAXI RANK OFFLOAD AND LOAD AND RETURN ALONG FORWARD ROUTE IN REVERSE.

ALTERNATIVE ROUTE

FROM P29 INTO HARRY MILLER ROAD, ALBERT STREET, INTO PHILLIP STREET AND ALONG ALEXANDRA STREET, INTO TAXI RANK.

2202EN2202EN00050183 - ESTCOURT TO MABHALONINI 12.6

FROM APPROVED TAXI RANK IN MABHALONINI, INTO AND ALONG R103, INTO DRUMMOND ROAD, LEFT INTO ALBERT STREET, RIGHT INTO PHILLIP STREET, INTO ALEXANDRA STREET, INTO ALEXANDRA STREET TAXI RANK AND RETURN ALONG THE FORWARD ROUTE IN REVERSE.

12.7 2202FN2202FN00050184 - FSIGODI WENI TO ESTCOURT

ZZUZZINZZUZZINUUSU 164 - ESIGODLWENI TO STOUDNI FROM APPROVED TAXI RANK IN ESIGODLWENI, INTO R17, INTO AND ALONG R103, INTO LORNE STREET, INTO HARDING STREET, INTO ALEXANDRA STREET, INTO ALEXANDRA TAXI RANK AND RETURN ALONG FORWARD ROUTE IN REVERSE.

12.8 2202EN2202EN00050196 - ESTCOURT - WEENEN

> FROM APPROVED TAXI RANK IN ESCOURT, ALEXANDRA STREET TO HARDING STREET, RIGHT INTO ALBERT STREET, INTO DRUMMOND STREET, INTO R103 TURN RIGHT INTO R74 (WEENEN), ENTER WEENEN INTO ADRIES PRETORIOUS STREET, INTO BELL STREET, JOIN VALLEY STREET, ENTER TAXI RANK OFFLOADING, LOADING AND RETURN ALONG FORWARD ROUTE ON REVERSE.



LGKZNG43-2023-JAN

**REGION: ALL** 

### 12.9 2202EN2202EN00050197 - GCINUSIZI TO ESCOURT

FROM APPROVED TAXI RANK IN KWA-GCINUSIZI TURN RIGHT INTO P29. LOADING AND OFFLOADING TOWARDS ESCOURT PASS MTSHEZI HIGH SCHOOL, PROCEED ALONG P29 INTO MARTIN ROAD, INTO HELLET ROAD, INTO CONNOR STREET, LEFT INTO ALEXANDRA STREET, INTO TAXI RANK AND RETURN ALONG THE FORWARD ROUTE IN REVERSE.

FROM P29 LEFT INTO HARRY MILLER ROAD, RIGHT INTO SUBWAY ROAD, RIGHT INTO ALBERT STREET, LEFT INTO PHILLIP STREET INTO ALEXANDRA STREET TAXI RANK AND RETURN ALONG FORWARD ROTE IN REVERSE.

SETTING DOWN AND PICKING UP PASSENGERS:

- 1. BACON FACTORY ROAD R103 INTO CONNOR STREET INTO ALEXANDRA STREET INTO TAXI RANK.
- 2. NARROWTEX INTO LOSKOP ROAD
- 3. MASONITE INTO BROOMCLIFFE ROAD; 4. MOSAIC INTO BANK ROAD.

#### 2202FN2202FN00050198 - HLATHIKHULU TO ESCOURT 12.10

FROM APPROVED TAXI RANK IN HLATHIKHULU INTO C1326, INTO P391, ALONG D1240, PROCEED ALONG P28-9 VIA NHLALAKAHLE NTABAMHLOPHE POLICE STATION, TURN TO P29 LOADING ALONG THE ROUTE UP DUTCH GOODHOME, OFFLOADING ONLY ALONG P29 INTO MARTIN ROAD, HELLET ROAD, RICHMOND ROAD, CONNOR STREET, TURN LET INTO ALEXANDRA STREET INTO TAXI RANK ESCOURT AND RETURN ALONG FORWARD ROUTE IN REVERSE

FROM APPROVED TAXI RANK IN HLATHIKHULU P170, INTO R103, INTO DRUMMOND ROAD, INTO ALBERT STREET INTO HARDING STREET, INTO ALEXANDRA STREET RANK ESCOURT, DIRECT AND RETURN .

FROM APPROVED TAXI RANK IN HLATHIKHULU P171 INTO R103, INTO P29, HARRY MILLER ROAD, SUBWAY ROAD, ALBERT STREET, PHILLIP STREET, ALONG ALEXANDRA STREET INTO TAXI RANK ESCOURT AND RETURN.

OTTOM APPROVED TAXI RANK IN HLATHIKHULU INTO P28 JOIN P379, PASSING KWADLAMINI, KWANDABA, JOIN P29, PROCEED TO HARRY MILLER ROAD, SUBWAY ROAD, INTO ALBERT STREET, PHILLIP STREET, ALEXANDRA STREET, INTO TAXI RANK ESCOURT. OFFLOADING, LOADING AND RETURN

SETTING DOWN AND PICKING UP PASSENGERS:

- BACON FACTORY ROAD R103 INTO CONNOR STREET INTO ALEXANDRA STREET INTO TAXI RANK.
- NARROWTEX INTO LOSKOP ROAD;
  MASONITE INTO BROOMCLIFFE ROAD;
  MASONITE INTO BANK ROAD; AND
- 5. MOSAIC INTO BANK ROAD.

### 12.11 2202EN2202EN00050201 - ESCOURT HOSTEL TO ESCOURT

FROM ESCOURT TAXI RANK INTO ALEXANDRA STREET, RIGHT INTO HARDING STREET, LEFT INTO ALBERT STREET, INTO EXTENSION ROAD, INTO DRUMMOND ROAD, LEFT INTO LORNE STREET, INTO R103, LEFT INTO KEMPS ROAD AND PROCEED TO THE HOSTEL TAXI RANK AND RETURN ALONG THE FORWARD ROUTE IN REVERSE

# 12.12

2202EN2202EN00050203 - ESTCOURT TO KWA-DLAMINI FROM APPROVED TAXI RANK IN KWA-DLAMINI INTO P379 LOADING AND OFFLOADING INTO EMTSHEZI HIGH SCHOOL AND TURN RIGHT INTO P29 NTABAMHLOPHE ROAD, OFFLOADING ONLY, PASS SHAYAMOYA, NEWLANDS, LOCKSLOY AND WEMBEZI, INTO MARTIN ROAD, HELLET ROAD, RICHMOND ROAD, CONNOR STREET, TURN LEFT INTO ALEXANDRA STREET INTO TAXI RANK AND RETURN THE FORWARD ROUTE IN REVERSE.

FROM P29 INTO HARRY MILLER ROAD, SUBWAY ROAD, ALBERT STREET, PHILLIP STREET, ALONG ALEXANDRA STREET INTO TAXI RANK

FROM P29 INTO HARRY MILLER ROAD, SUBWAY ROAD, ALBERT STREET, PHILLIP STREET, ALONG ALEXANDRA STREET INTO TAXI RANK OFFLOADING, LOADING AND RETURN.

### 2202EN2202EN00050204 - MHUBHENI TO ESTCOURT 12.13

22/02/EN/20/2EN/20/2042- MHUBBHENI TO ESTOUDHI FROM MHUBHENI TAXI RANK INTO D1381 LOADING AND OFFLOADING ALONG THE WAY. PASS GREYSTONE, HILTON FARM, WEMBEZI OFFLOADING AND TURN RIGHT INTO P29 NTABAMHLOPHE ROAD, OFFLOADING, INTO MARTIN ROAD, HELLET ROAD, RICHMOND ROAD, CONNOR STREET, AND TURN LEFT INTO ALEXANDRA STREET INTO TAXI RANK AND RETURN ALONG THE FORWARD ROUTE IN REVERSE. FROM MHUBHENI ALONG P17, DALTON, LOADING AND OFFLOADING ALONG THE WAY, PASS GREYSTONE, BLUE HAZE, INTO P29 NTABAMHLOPHE

THEM MIT IN ALONG 117, DALTON, LOADING AND OFFLOADING ALONG THE WAY, PASS GREYSTONE, BLUE HAZE, INTO P29 NTABAMHLOPHE ROAD, INTO MARTIN ROAD, HELLET ROAD, CONNOR STREET, AND TURN LEFT INTO ALEXANDRA STREET, INTO TAXI RANK, OFFLOADING, LOADING AND RETURN.

FROM P29 INTO HARRY MILLER ROAD, RIGHT INTO SUBWAY ROAD, RIGHT INTO ALBERT STREET, LEFT INTO PHILLIP STREET, INTO ALEXANDRA STREET, INTO THE TAXI RANK AND RETURN.

FROM P29. INTO HARY MILLER ROAD, INTO SUBWAY ROAD,INTO ALBERT STREET INTO PHILLIPS STREET INTO ALEXANDRA STREET INTO TAXI RANK

### 12.14 2202EN2202EN00050205 - MDWEBU TO ESCOURT

FROM APPROVED TAXI RANK IN NDWEBU INTO AND ALONG D1382, LEFT INTO P29, PASS EMTSHEZI HIGH SCHOOL, SHAYAMOYA, NEWLANDS, LOCHSLOY, WEMBEZI, INTO MARTIN ROAD, HELLET ROAD, RICHMOND ROAD, CONNOR STREET, LEFT INTO ALEXANDRA STREET, INTO TAXI RANK AND RETURN ALONG THE FORWARD IN REVERSE.

### 12.15 2202EN2202EN00050206 - PHAPHAKHULU TO ESCOURT

FROM APPROVED TAXI RANK IN PHAPHAKHULU, INTO SAGITTARIUS AVENUE, PHAPHAKHULU INTO R74, WEENEN ROAD AND LEFT TO ESIGODLWENI, LOADING AND OFFLOADING AND TURN RIGHT INTO R74, INTO R103, INTO LORNE STREET, INTO HARDING STREET AND TURN RIGHT INTO ALEXANDRA STREET INTO THE TAXI RANK, OFFLOADING, LOADING AND RETURN ALONG THE FORWARD ROUTE IN REVERSE.



LGKZNG43-2023-JAN

**REGION: ALL** 

### 2202EN2202EN00050207 - SHAYAMOYA TO ESCOURT. 12.16

FROM APPROVED TAXI RANK IN KWA-XABA STORE, INTO BOSHI, INTO SHAYAMOYA A, INTO SHAYAMOYA B , RIGHT INTO P29, NTABAMHLOPHE ROAD, LOADING AND OFFLOADING, PASS SHAYAMOYA, NEWLANDS, LOCHSLOY, WEMBEZI, OFFLOADING ONLY, INTO MARTIN ROAD, INTO HELLET ROAD, RICHMOND ROAD, CONNOR STREET, INTO ALEXANDRA STREET INTO THE TAXI RANK. OFFLOADING, LOADING AND RETURN ALONG THE FORWARD ROUTE IN REVERSE.

FROM P29 INTO HARRY MILLER ROAD, SUBWAY ROAD, ALBERT STREET, ALONG ALEXANDRA STREET INTO THE TAXI RANK AND RETURN ALONG THE FORWARD ROUTE IN REVERSE.

SETTING DOWN AND PICKING UP PASSENGERS:

1.BACON FACTORY ROAD R103 INTO CONNOR STREET INTO ALEXANDRA STREET INTO TAXI RANK.

2.NARROWTEX INTO LOSKOP ROAD.

3.MASONITE INTO BROOMCLIFFE ROAD.

4.MASONITE INTO BANK ROAD. 5.MOSAIC INTO BANK ROAD.

### 12.17 2202EN2202EN00050208 - ESTCOURT TO ESTCOURT

ZZOZENIZZOZENOU030208 - ESTOUGHT TO ESTOUGHT TO ESTOUGHT TO FROM APPROVED TAXI RANK IN MYUNDLWENI KWANDABA, MHLUNGWINI SCHOOL, A 1416, LOADING AND OFFLOADING INTO EMTSHEZI HIGH SCHOOL, INTO P29, NTABAMHLOPHE ROAD, OFFLOADING ONLY PASS SHAYAMOYA, NEWLANDS, LOCKSLOY, WEMBEZI INTO A MARTIN ROAD, HELLET ROAD, RICHMOND ROAD, CONNOR STREET AND TURN LEFT INTO ALEXANDRA STREET INTO THE TAXI RANK, OFFLOADING AND LOADING AND RETURN ALONG THE FORWARD ROUTE IN REVERSE

### ALTERNATIVE

INTO HARRY MILLER ROAD, SUBWAY ROAD, ALBERT STREET ALONG ALEXANDRA STREET, INTO THE TAXI RANK, OFFLOADING, LOADING FROM P29 INT AND RETURN.

#### 12.18 2202EN2202EN00050210 - SOBABILI TO ESCOURT

FROM APPROVED TAXI RANK IN SOBABILI, INTO AND ALONG D1241, LEFT INTO P29 NTABAMHLOPHE ROAD LOADING AND OFFLOADING. PASS EMTSHEZI HIGH SCHOOL, SHAYAMOYA, NEWLANDS, LOCHSLOY, WEMBEZI INTO MARTIN ROAD, HELLET ROAD, RICHMOND ROAD, CONNOR STREET, TURN LEFT INTO ALEXANDRA STREET INTO THE TAXI RANK AND RETURN ALONG THE FORWARD ROUTE IN REVERSE

### ALTRERANTIVE ROUTE

FROM P29 INTO HARRY MILLER ROAD, SUBWAY ROAD, ALBERT STREET, PHILLIP STREET ALONG ALEXANDRA STREET INTO THE TAXI RANK AND RETURN

SETTING DOWN AND PICKING UP PASSENGERS:

1.BACON FACTORY ROAD R103 INTO CONNOR STREET INTO ALEXANDRA

STREET INTO TAXI RANK.

2.NARROWTEX INTO LOSKOP ROAD.

3.MASONITE INTO BROOMCLIFFE ROAD. 4 MASONITE INTO BANK BOAD

5.MOSAIC INTO BANK ROAD.

### 2202EN2203BL10050215 - ESTCOURT TO ZWELISHA: 12.19

FROM APPROVED TAXI RANK IN ZWELITSHA LOCATION AND TURN LEFT INTO P29 NTABAMHLOPHE ROAD LOADING AND OFFLOADING ALONG THE WAY. UP TO WEMBEZI, PROCEED ALONG P29, INTO MARTIN ROAD, HELLET ROAD, RICHMOND ROAD, CONNOR STREET, TURN INTO ALEXANDRA STREET INTO TAXI RANK AND RETURN ALONG THE FORWARD ROUTE IN REVERSE.

# 12.20

KZPRERC2796246 - ESTCOURT TO KHWEZI FROM APPROVED TAXI RANK IN ESTCOURT WITH PASSENGERS TURN RIGHT INTO ALEXANDRA STREET CROSSING ROBOTS TURN RIGHT PATERSON STREET, LEFT INTO ALBERT STREET DROP/PICK ALONG LEFT LORNE STREET CROSSING THE BRIDGE DROP/PICK PROCEED, TURN LEFT KEMPS ROAD, PROCEED STRAIGHT THEN RIGHT UNNAMED ROAD TO KHWEZI DROPPING OFF PASSENGERS AND PICKING UP PASSENGERS ALONG ROAD IN REVERSE ROUTES TO ESTCOURT TAXI RANK. ALTERNATIVE BACKWARD ROUTE:

ARCHIVATIVE DOCUMENT TO THE PASSENGERS INTO LEFT KEMPS ROAD, TURN RIGHT R103 CROSSING THE BRIDGE BECOMES LORNE STREET STRAIGHT TILL HARDING STREET LEFT ALBERT STREET RIGHT PHILIP STREET THEN RIGHT INTO APPROVED TAXI RANK IN ESTCOURT DROPPING/PICKING PASSENGERS.



LGKZNG43-2023-JAN

**REGION: ALL** 

Application Number: APP0149213 1)

3) Applicant: SC MDAKANE ID NO. 8006067073089

Association: ESTCOURT DISTRICT TAXI ASSOCIATION

Existing Licence Holder: NOT APPLICABLE 5)

**ID NO.** NOT APPLICABLE

**Existing Licence Holder Address:** 6)

NOT APPLICABLE

O BOX 7078

**ESTCOURT** 

Applicant Address:

Type of application: NEW OPERATING LICENCE 7)

Vehicle Type: MINIBUS 9) Region: UTHUKELA

11)

8) **Operating Licence Number: NOTAVAILABLE** 

Gazette Number: LGKZNG43-2023-JAN

1 X 15 (SEATED) + 0 (STANDING) 10)

12.1 2202EK2202EN00050211 - WEMBEZI TO ESCOURT

> FROM APPROVED TAXI RANK IN WEMBEZI TO APPROVED TAXI RANK IN ESCOURT AND WEMBEZI RANK, INTO LONGHOMES, MAHHASHINI, KHWEZI, V. Q. DEPO, FIVE ROOM, NKWEZELA, TURN LEFT TO LOCKSLOY, NEWLANDS, LOADING AND OFFLOADING AND TURN INTO C SECTION LOADING AND OFFLOADING TURN RIGHT INTO P29 NTABAMHLOPHE ROAD INTO MARTIN ROAD, HELLET ROAD, CONNOR STREET AND TURN LEFT INTO ALEXANDRA STREET INTO TAXI RANK, OFFLOADING AND LOADING AND RETURN ALONG THE FORWARD ROUTE IN REVERSE.

2)

4)

ALTERNATIVE ROUTE

FROM P29 NTABAMHLOPHE ROAD, INTO HARRY MILLER ROAD, SUBWAY ROAD, ALBERT STREET, PHILLIP STREET, AND TURN RIGHT INTO ALEXANDRA STREET INTO TAXI RANK. OFFLOADING, LOADING AND RETURN THE FORWARD ROUTE IN REVERSE.

SETTING DOWN AND PICKING UP PASSENGERS:

1. BACON FACTORY ROAD R103 INTO CONNOR STREET INTO ALEXANDRA STREET INTO TAXI RANK.

- 2. NARROWTEX INTO LOSKOP ROAD.
  3. MASONITE INTO BROOMCLIFFE ROAD.
  4. MASONITE INTO BANK ROAD.

- 5. MOSAIC INTO BANK ROAD.

2202EN2202DR10050199 - HLATHIKHULU TO MOOI RIVER 12.2

> FROM HLATHIKHULU TAXI RANK, INTO P169, PROCEED TO P1-7, INTO K. P. X. 0088 MOOI RIVER TAXI RANK AND RETURN ALONG THE FORWARD ROUTE IN REVERSE.

2202EN2202EN00050177 - CHARTER: FROM ESTCOURT TAXI RANK TO POINT WITHIN THE PROVINCE KZN ONLY. NO PICKING OR SETTING DOWN OF 12.3 PASSENGERS EN ROUTE.

12.4

2202EN2202EN00050181 - CORNFIELDS TO ESCOURT FROM APPROVED TAXI RANK IN CORNFIELDS ALONG D489 LEFT INTO R74, LEFT INTO R103, INTO LORNE STREET, INTO HARDING STREET, INTO ALEXANDRA STREET TO APPROVED TAXI RANK IN ALEXANDRA STREET AND RETURN ALONG THE FORWARD ROUTE IN REVERSE (SUBJECT TO RESTRICTION NUMBER 5, PICKING UP AND SETTING DOWN ENROUTE).

ALTERNATIVE ROUTE

APPROVED TAXI RANK IN FRERE, TURN RIGHT INTO R103, INTO LORNE STREET, INTO HARDING STREET, TURN INTO ALEXANDRA STREET INTO APPROVED TAXI RANK IN ALEXANDRA STREET AND RETURN ALONG FORWARD ROUTE IN REVERSE.

SETTING DOWN AND PICKING UP PASSENGERS.

- 1. BACON FACTORY ROAD R103 INTO CONNOR STREET INTO ALEXANDRA STREET INTO TAXI RANK. 2. NARROWTEX INTO LOSKOP ROAD.
- 3. MASONITE INTO BROOMCLIFFE ROAD.
- MASONITE INTO BANK ROAD.

12.5

2202EN2202EN00050182 - DUTCH GOODHOME - ESTCOURT
FROM APPROVED TAXI RANK IN D1246, DUTCH GOODHOME TURN RIGHT TO P29 LOADING TOWARDS ESCOURT PASS UMTSHEZI HIGH SCHOOL,
PROCEED ALONG P29 OFFLOADING, PASS SHAYAMOYA, NEWLANDS, LOCKSLOY, WEMBEZI TOWNSHIP ALONG P29 INTO MARTIN ROAD, HELLET
ROAD, RICHMOND ROAD, CONNOR STREET, TURN LEFT TO ALEXANDRA STREET INTO TAXI RANK OFFLOAD AND LOAD AND RETURN ALONG FORWARD ROUTE IN REVERSE

ALTERNATIVE ROUTE

FROM P29 INTO HARRY MILLER ROAD, ALBERT STREET, INTO PHILLIP STREET AND ALONG ALEXANDRA STREET, INTO TAXI RANK.

2202EN2202EN00050183 - ESTCOURT TO MABHALONINI 12.6

FROM APPROVED TAXI RANK IN MABHALONINI, INTO AND ALONG R103, INTO DRUMMOND ROAD, LEFT INTO ALBERT STREET, RIGHT INTO PHILLIP STREET, INTO ALEXANDRA STREET, INTO ALEXANDRA STREET TAXI RANK AND RETURN ALONG THE FORWARD ROUTE IN REVERSE.

12.7 2202FN2202FN00050184 - FSIGODI WENI TO ESTCOURT

ZZUZZINZZUZZINOUSSI 164 - ESIGODUWENI 107 ESIGODNI FROM APPROVED TAXI RANK IN ESIGODUWENI, INTO R17, INTO AND ALONG R103, INTO LORNE STREET, INTO HARDING STREET, INTO ALEXANDRA STREET, INTO ALEXANDRA TAXI RANK AND RETURN ALONG FORWARD ROUTE IN REVERSE.

12.8 2202EN2202EN00050197 - GCINUSIZI TO ESCOURT

FROM APPROVED TAXI RANK IN KWA-GCINUSIZI TURN RIGHT INTO P29, LOADING AND OFFLOADING TOWARDS ESCOURT PASS MTSHEZI HIGH SCHOOL, PROCEED ALONG P29 INTO MARTIN ROAD, INTO HELLET ROAD, INTO CONNOR STREET, LEFT INTO ALEXANDRA STREET, INTO TAXI RANK AND RETURN ALONG THE FORWARD ROUTE IN REVERSE.

ALTERNATIVE BOUTE

FROM P29 LEFT INTO HARRY MILLER ROAD, RIGHT INTO SUBWAY ROAD, RIGHT INTO ALBERT STREET, LEFT INTO PHILLIP STREET INTO ALEXANDRA STREET TAXI RANK AND RETURN ALONG FORWARD ROTE IN REVERSE.

SETTING DOWN AND PICKING UP PASSENGERS:

- BACON FACTORY ROAD R103 INTO CONNOR STREET INTO ALEXANDRA STREET INTO TAXI RANK.
- 2. NARROWTEX INTO LOSKOP ROAD:
- 3. MASONITE INTO BROOMCLIFFE BOAD:
- 4. MOSAIC INTO BANK ROAD.



LGKZNG43-2023-JAN

**REGION: ALL** 

12.9 2202EN2202EN00050198 - HLATHIKHULU TO ESCOURT

FROM APPROVED TAXI RANK IN HLATHIKHULU INTO C1326, INTO P391, ALONG D1240, PROCEED ALONG P28-9 VIA NHLALAKAHLE NTABAMHLOPHE POLICE STATION, TURN TO P29 LOADING ALONG THE ROUTE UP DUTCH GOODHOME, OFFLOADING ONLY ALONG P29 INTO MARTIN ROAD, HELLET ROAD, RICHMOND ROAD, CONNOR STREET, TURN LET INTO ALEXANDRA STREET INTO TAXI RANK ESCOURT AND RETURN ALONG FORWARD ROUTE IN REVERSE.

SROM APPROVED TAXI RANK IN HLATHIKHULU P170, INTO R103, INTO DRUMMOND ROAD, INTO ALBERT STREET INTO HARDING STREET, INTO ALEXANDRA STREET RANK ESCOURT, DIRECT AND RETURN

OTT.

HEROM APPROVED TAXI RANK IN HLATHIKHULU P171 INTO R103, INTO P29, HARRY MILLER ROAD, SUBWAY ROAD, ALBERT STREET, PHILLIP STREET, ALONG ALEXANDRA STREET INTO TAXI RANK ESCOURT AND RETURN.

FROM APPROVED TAXI RANK IN HLATHIKHULU INTO P28 JOIN P379, PASSING KWADLAMINI, KWANDABA, JOIN P29, PROCEED TO HARRY MILLER ROAD, SUBWAY ROAD, INTO ALBERT STREET, PHILLIP STREET, ALEXANDRA STREET, INTO TAXI RANK ESCOURT. OFFLOADING, LOADING AND RETURN.

SETTING DOWN AND PICKING UP PASSENGERS:

- 1. BACON FACTORY ROAD R103 INTO CONNOR STREET INTO ALEXANDRA STREET INTO TAXI RANK.
- 2. NARROWTEX INTO LOSKOP ROAD; 3. MASONITE INTO BROOMCLIFFE RO 4. MASONITE INTO BANK ROAD; AND

- MOSAIC INTO BANK ROAD.

### 2202EN2202EN00050200 - ESCOURT TO HOSPITAL. 12.10

FROM ALEXANDRA TAXI RANK RIGHT INTO HARDING STREET, LEFT INTO ALBERT STREET, RIGHT INTO DRUMMOND ROAD, INTO LORNE STREET (R103), TO HOSPITAL TAXI RANK AND RETURN ALONG R103, INTO LORNE STREET, INTO HARDING STREET, INTO ALEXANDRA STREET INTO THE TAXI RANK

OR

ESCOURT TAXI RANK INTO ALEXANDRA STREET, LEFT INTO HARDING STREET, INTO THE R103 AND PROCEED TO COLITA AND RETURN ALONG THE FORWARD ROUTE IN REVERSE.

12.11 2202EN2202EN00050201 - ESCOURT HOSTEL TO ESCOURT

> FROM ESCOURT TAXI RANK INTO ALEXANDRA STREET, RIGHT INTO HARDING STREET, LEFT INTO ALBERT STREET, INTO EXTENSION ROAD, INTO DRUMMOND ROAD, LEFT INTO LORNE STREET, INTO R103, LEFT INTO KEMPS ROAD AND PROCEED TO THE HOSTEL TAXI RANK AND RETURN ALONG THE FORWARD ROUTE IN REVERSE

12.12 2202EN2202EN00050203 - ESTCOURT TO KWA-DLAMINI

PROM APPROVED TAXI RANK IN KWA-DLAMINI INTO P379 LOADING AND OFFLOADING INTO EMTSHEZI HIGH SCHOOL AND TURN RIGHT INTO P29 NTABAMHLOPHE ROAD, OFFLOADING ONLY, PASS SHAYAMOYA, NEWLANDS, LOCKSLOY AND WEMBEZI, INTO MARTIN ROAD, HELLET ROAD, RICHMOND ROAD, CONNOR STREET, TURN LEFT INTO ALEXANDRA STREET INTO TAXI RANK AND RETURN THE FORWARD ROUTE IN REVERSE.

FROM P29 INTO HARRY MILLER ROAD, SUBWAY ROAD, ALBERT STREET, PHILLIP STREET, ALONG ALEXANDRA STREET INTO TAXI RANK OFFI OADING I OADING AND RETURN

P29 INTO HARRY MILLER ROAD, SUBWAY ROAD, ALBERT STREET, PHILLIP STREET, ALONG ALEXANDRA STREET INTO TAXI RANK OFFLOADING, LOADING AND RETURN.

2202EN2202EN00050204 - MHUBHENI TO ESTCOURT 12.13

FROM MHUBHENI TAXI RANK INTO D1381 LOADING AND OFFLOADING ALONG THE WAY. PASS GREYSTONE, HILTON FARM, WEMBEZI OFFLOADING FROM WINDSHEN TAXI RAIN INTO 1733 LACODING AND OFFLOADING ALONG THE WAT. FASS GRETSTONE, RILTON FARM, WEMBEZTOFFLOADING AND TURN RIGHT INTO P29 NTABAMHLOPHE ROAD, OFFLOADING, INTO MARTIN ROAD, HELLET ROAD, RICHMOND ROAD, CONNOR STREET, AND TURN LEFT INTO ALEXANDRA STREET INTO TAXI RANK AND RETURN ALONG THE FORWARD ROUTE IN REVERSE. FROM MHUBHENI ALONG P17, DALTON, LOADING AND OFFLOADING ALONG THE WAY, PASS GREYSTONE, BLUE HAZE, INTO P29 NTABAMHLOPHE ROAD, INTO MARTIN ROAD, HELLET ROAD, CONNOR STREET, AND TURN LEFT INTO ALEXANDRA STREET, INTO TAXI RANK, OFFLOADING, LOADING

FROM P29 INTO HARRY MILLER ROAD, RIGHT INTO SUBWAY ROAD, RIGHT INTO ALBERT STREET, LEFT INTO PHILLIP STREET, INTO ALEXANDRA STREET, INTO THE TAXI RANK AND RETURN.

FROM P29, INTO HARY MILLER ROAD, INTO SUBWAY ROAD, INTO ALBERT STREET INTO PHILLIPS STREET INTO ALEXANDRA STREET INTO TAXI RANK

12.14 2202EN2202EN00050205 - MDWEBU TO ESCOURT

> FROM APPROVED TAXI RANK IN NDWEBU INTO AND ALONG D1382, LEFT INTO P29, PASS EMTSHEZI HIGH SCHOOL, SHAYAMOYA, NEWLANDS, LOCHSLOY, WEMBEZI, INTO MARTIN ROAD, HELLET ROAD, RICHMOND ROAD, CONNOR STREET, LEFT INTO ALEXANDRA STREET, INTO TAXI RANK AND RETURN ALONG THE FORWARD IN REVERSE.

12.15 2202EN2202EN00050206 - PHAPHAKHULU TO ESCOURT

> FROM APPROVED TAXI RANK IN PHAPHAKHULU, INTO SAGITTARIUS AVENUE, PHAPHAKHULU INTO R74, WEENEN ROAD AND LEFT TO ESIGODLWENI, LOADING AND OFFLOADING AND TURN RIGHT INTO R74, INTO R103, INTO LORNE STREET, INTO HARDING STREET AND TURN RIGHT INTO ALEXANDRA STREET INTO THE TAXI RANK, OFFLOADING, LOADING AND RETURN ALONG THE FORWARD ROUTE IN REVERSE.



LGKZNG43-2023-JAN

**REGION: ALL** 

### 2202EN2202EN00050207 - SHAYAMOYA TO ESCOURT. 12.16

FROM APPROVED TAXI RANK IN KWA-XABA STORE, INTO BOSHI, INTO SHAYAMOYA A, INTO SHAYAMOYA B , RIGHT INTO P29, NTABAMHLOPHE ROAD, LOADING AND OFFLOADING, PASS SHAYAMOYA, NEWLANDS, LOCHSLOY, WEMBEZI, OFFLOADING ONLY, INTO MARTIN ROAD, INTO HELLET ROAD, RICHMOND ROAD, CONNOR STREET, INTO ALEXANDRA STREET INTO THE TAXI RANK. OFFLOADING, LOADING AND RETURN ALONG THE FORWARD ROUTE IN REVERSE.

FROM P29 INTO HARRY MILLER ROAD, SUBWAY ROAD, ALBERT STREET, ALONG ALEXANDRA STREET INTO THE TAXI RANK AND RETURN ALONG THE FORWARD ROUTE IN REVERSE.

SETTING DOWN AND PICKING UP PASSENGERS:

1.BACON FACTORY ROAD R103 INTO CONNOR STREET INTO ALEXANDRA STREET INTO TAXI RANK.

2.NARROWTEX INTO LOSKOP ROAD.

3.MASONITE INTO BROOMCLIFFE ROAD.

4.MASONITE INTO BANK ROAD. 5.MOSAIC INTO BANK ROAD.

### 12.17 2202EN2202EN00050208 - ESTCOURT TO ESTCOURT

ZZOZENIZZOZENOU030208 - ESTOUGHT TO ESTOUGHT TO ESTOUGHT TO FROM APPROVED TAXI RANK IN MYUNDLWENI KWANDABA, MHLUNGWINI SCHOOL, A 1416, LOADING AND OFFLOADING INTO EMTSHEZI HIGH SCHOOL, INTO P29, NTABAMHLOPHE ROAD, OFFLOADING ONLY PASS SHAYAMOYA, NEWLANDS, LOCKSLOY, WEMBEZI INTO A MARTIN ROAD, HELLET ROAD, RICHMOND ROAD, CONNOR STREET AND TURN LEFT INTO ALEXANDRA STREET INTO THE TAXI RANK, OFFLOADING AND LOADING AND RETURN ALONG THE FORWARD ROUTE IN REVERSE

### ALTERNATIVE

INTO HARRY MILLER ROAD, SUBWAY ROAD, ALBERT STREET ALONG ALEXANDRA STREET, INTO THE TAXI RANK, OFFLOADING, LOADING FROM P29 INT AND RETURN.

#### 12.18 2202EN2202EN00050210 - SOBABILI TO ESCOURT

FROM APPROVED TAXI RANK IN SOBABILI, INTO AND ALONG D1241, LEFT INTO P29 NTABAMHLOPHE ROAD LOADING AND OFFLOADING. PASS EMTSHEZI HIGH SCHOOL, SHAYAMOYA, NEWLANDS, LOCHSLOY, WEMBEZI INTO MARTIN ROAD, HELLET ROAD, RICHMOND ROAD, CONNOR STREET, TURN LEFT INTO ALEXANDRA STREET INTO THE TAXI RANK AND RETURN ALONG THE FORWARD ROUTE IN REVERSE

### ALTRERANTIVE ROUTE

FROM P29 INTO HARRY MILLER ROAD, SUBWAY ROAD, ALBERT STREET, PHILLIP STREET ALONG ALEXANDRA STREET INTO THE TAXI RANK AND RETURN

SETTING DOWN AND PICKING UP PASSENGERS:

1.BACON FACTORY ROAD R103 INTO CONNOR STREET INTO ALEXANDRA

STREET INTO TAXI RANK.

2.NARROWTEX INTO LOSKOP ROAD.

3.MASONITE INTO BROOMCLIFFE ROAD.

4 MASONITE INTO BANK BOAD

5.MOSAIC INTO BANK ROAD.

### 2202EN2203BL10050215 - ESTCOURT TO ZWELISHA: 12.19

FROM APPROVED TAXI RANK IN ZWELITSHA LOCATION AND TURN LEFT INTO P29 NTABAMHLOPHE ROAD LOADING AND OFFLOADING ALONG THE WAY. UP TO WEMBEZI, PROCEED ALONG P29, INTO MARTIN ROAD, HELLET ROAD, RICHMOND ROAD, CONNOR STREET, TURN INTO ALEXANDRA STREET INTO TAXI RANK AND RETURN ALONG THE FORWARD ROUTE IN REVERSE.

# 12.20

KZPRERC2796246 - ESTCOURT TO KHWEZI FROM APPROVED TAXI RANK IN ESTCOURT WITH PASSENGERS TURN RIGHT INTO ALEXANDRA STREET CROSSING ROBOTS TURN RIGHT PATERSON STREET, LEFT INTO ALBERT STREET DROP/PICK ALONG LEFT LORNE STREET CROSSING THE BRIDGE DROP/PICK PROCEED, TURN LEFT KEMPS ROAD, PROCEED STRAIGHT THEN RIGHT UNNAMED ROAD TO KHWEZI DROPPING OFF PASSENGERS AND PICKING UP PASSENGERS ALONG ROAD IN REVERSE ROUTES TO ESTCOURT TAXI RANK. ALTERNATIVE BACKWARD ROUTE:

ARCHIVATIVE DOCUMENT TO THE PASSENGERS INTO LEFT KEMPS ROAD, TURN RIGHT R103 CROSSING THE BRIDGE BECOMES LORNE STREET STRAIGHT TILL HARDING STREET LEFT ALBERT STREET RIGHT PHILIP STREET THEN RIGHT INTO APPROVED TAXI RANK IN ESTCOURT DROPPING/PICKING PASSENGERS.



LGKZNG43-2023-JAN

**REGION: ALL** 

Application Number: APP0149214 1)

3) Applicant: SC KHUMALO ID NO. 7812085415082

Association: ESTCOURT DISTRICT TAXI ASSOCIATION

Existing Licence Holder: NOT APPLICABLE 5)

**ID NO.** NOT APPLICABLE

Vehicle Type: MINIBUS 9)

Region: UTHUKELA 11)

7)

8) **Operating Licence Number: NOTAVAILABLE** 

**Existing Licence Holder Address:** 

Gazette Number: LGKZNG43-2023-JAN

1 X 15 (SEATED) + 0 (STANDING) 10)

Applicant Address: O BOX 1028

NOT APPLICABLE

**ESTCOURT** 

12.1 2202EK2202EN00050211 - WEMBEZI TO ESCOURT

Type of application: NEW OPERATING LICENCE

FROM APPROVED TAXI RANK IN WEMBEZI TO APPROVED TAXI RANK IN ESCOURT AND WEMBEZI RANK, INTO LONGHOMES, MAHHASHINI, KHWEZI, V. Q. DEPO, FIVE ROOM, NKWEZELA, TURN LEFT TO LOCKSLOY, NEWLANDS, LOADING AND OFFLOADING AND TURN INTO C SECTION LOADING AND OFFLOADING TURN RIGHT INTO P29 NTABAMHLOPHE ROAD INTO MARTIN ROAD, HELLET ROAD, CONNOR STREET AND TURN LEFT INTO ALEXANDRA STREET INTO TAXI RANK, OFFLOADING AND LOADING AND RETURN ALONG THE FORWARD ROUTE IN REVERSE.

2)

4)

6)

ALTERNATIVE ROUTE

FROM P29 NTABAMHLOPHE ROAD, INTO HARRY MILLER ROAD, SUBWAY ROAD, ALBERT STREET, PHILLIP STREET, AND TURN RIGHT INTO ALEXANDRA STREET INTO TAXI RANK. OFFLOADING, LOADING AND RETURN THE FORWARD ROUTE IN REVERSE.

SETTING DOWN AND PICKING UP PASSENGERS:

1. BACON FACTORY ROAD R103 INTO CONNOR STREET INTO ALEXANDRA STREET INTO TAXI RANK.

2. NARROWTEX INTO LOSKOP ROAD.
3. MASONITE INTO BROOMCLIFFE ROAD.
4. MASONITE INTO BANK ROAD.

5. MOSAIC INTO BANK ROAD.

2202EN2202DR10050199 - HLATHIKHULU TO MOOI RIVER 12.2

> FROM HLATHIKHULU TAXI RANK, INTO P169, PROCEED TO P1-7, INTO K. P. X. 0088 MOOI RIVER TAXI RANK AND RETURN ALONG THE FORWARD ROUTE IN REVERSE.

12.3 2202EN2202EN00050177 - CHARTER: FROM ESTCOURT TAXI RANK TO POINT WITHIN THE PROVINCE KZN ONLY. NO PICKING OR SETTING DOWN OF PASSENGERS EN ROUTE.

12.4

2202EN2202EN00050181 - CORNFIELDS TO ESCOURT FROM APPROVED TAXI RANK IN CORNFIELDS ALONG D489 LEFT INTO R74, LEFT INTO R103, INTO LORNE STREET, INTO HARDING STREET, INTO ALEXANDRA STREET TO APPROVED TAXI RANK IN ALEXANDRA STREET AND RETURN ALONG THE FORWARD ROUTE IN REVERSE (SUBJECT TO RESTRICTION NUMBER 5, PICKING UP AND SETTING DOWN ENROUTE).

ALTERNATIVE ROUTE

FROM APPROVED TAXI RANK IN FRERE, TURN RIGHT INTO R103, INTO LORNE STREET, INTO HARDING STREET, TURN INTO ALEXANDRA STREET INTO APPROVED TAXI RANK IN ALEXANDRA STREET AND RETURN ALONG FORWARD ROUTE IN REVERSE.
SETTING DOWN AND PICKING UP PASSENGERS.

1. BACON FACTORY ROAD R103 INTO CONNOR STREET INTO ALEXANDRA STREET INTO TAXI RANK. 2. NARROWTEX INTO LOSKOP ROAD.

3. MASONITE INTO BROOMCLIFFE ROAD. MASONITE INTO BANK ROAD.

5. MOSAIC INTO BANK ROAD.

12.5

2202EN2022EN20050182 - DUTCH GOODHOME - ESTCOURT
FROM APPROVED TAXI RANK IN D1246, DUTCH GOODHOME TURN RIGHT TO P29 LOADING TOWARDS ESCOURT PASS UMTSHEZI HIGH SCHOOL,
PROCEED ALONG P29 OFFLOADING, PASS SHAYAMOYA, NEWLANDS, LOCKSLOY, WEMBEZI TOWNSHIP ALONG P29 INTO MARTIN ROAD, HELLET
ROAD, RICHMOND ROAD, CONNOR STREET, TURN LEFT TO ALEXANDRA STREET INTO TAXI RANK OFFLOAD AND LOAD AND RETURN ALONG FORWARD ROUTE IN REVERSE.

ALTERNATIVE ROUTE

FROM P29 INTO HARRY MILLER ROAD, ALBERT STREET, INTO PHILLIP STREET AND ALONG ALEXANDRA STREET, INTO TAXI RANK.

2202EN2202EN00050183 - ESTCOURT TO MABHALONINI 12.6

FROM APPROVED TAXI RANK IN MABHALONINI, INTO AND ALONG R103, INTO DRUMMOND ROAD, LEFT INTO ALBERT STREET, RIGHT INTO PHILLIP STREET, INTO ALEXANDRA STREET, INTO ALEXANDRA STREET TAXI RANK AND RETURN ALONG THE FORWARD ROUTE IN REVERSE.

2202EN2202EN00050184 - ESIGODLWENI TO ESTCOURT 12.7

FROM APPROVED TAXI RANK IN ESIGODLWENI, INTO R17, INTO AND ALONG R103, INTO LORNE STREET, INTO HARDING STREET, INTO ALEXANDRA STREET, INTO ALEXANDRA TAXI RANK AND RETURN ALONG FORWARD ROUTE IN REVERSE.



LGKZNG43-2023-JAN

**REGION: ALL** 

### 12.8 2202EN2202EN00050198 - HLATHIKHULU TO ESCOURT

FROM APPROVED TAXI RANK IN HLATHIKHULU INTO C1326, INTO P391, ALONG D1240, PROCEED ALONG P28-9 VIA NHLALAKAHLE NTABAMHLOPHE POLICE STATION, TURN TO P29 LOADING ALONG THE ROUTE UP DUTCH GOODHOME, OFFLOADING ONLY ALONG P29 INTO MARTIN ROAD, HELLET ROAD, RICHMOND ROAD, CONNOR STREET, TURN LET INTO ALEXANDRA STREET INTO TAXI RANK ESCOURT AND RETURN ALONG FORWARD ROUTE IN REVERSE.

SROM APPROVED TAXI RANK IN HLATHIKHULU P170, INTO R103, INTO DRUMMOND ROAD, INTO ALBERT STREET INTO HARDING STREET, INTO ALEXANDRA STREET RANK ESCOURT, DIRECT AND RETURN

ONION TROM APPROVED TAXI RANK IN HLATHIKHULU P171 INTO R103, INTO P29, HARRY MILLER ROAD, SUBWAY ROAD, ALBERT STREET, PHILLIP STREET, ALONG ALEXANDRA STREET INTO TAXI RANK ESCOURT AND RETURN.

FROM APPROVED TAXI RANK IN HLATHIKHULU INTO P28 JOIN P379, PASSING KWADLAMINI, KWANDABA, JOIN P29, PROCEED TO HARRY MILLER ROAD, SUBWAY ROAD, INTO ALBERT STREET, PHILLIP STREET, ALEXANDRA STREET, INTO TAXI RANK ESCOURT. OFFLOADING, LOADING AND RETURN.

SETTING DOWN AND PICKING UP PASSENGERS:

- 1. BACON FACTORY ROAD R103 INTO CONNOR STREET INTO ALEXANDRA STREET INTO TAXI RANK.
- 2. NARROWTEX INTO LOSKOP ROAD; 3. MASONITE INTO BROOMCLIFFE ROAD; 4. MASONITE INTO BANK ROAD; AND
- MOSAIC INTO BANK ROAD.

### 12.9 2202EN2202EN00050201 - ESCOURT HOSTEL TO ESCOURT

FROM ESCOURT TAXI RANK INTO ALEXANDRA STREET, RIGHT INTO HARDING STREET, LEFT INTO ALBERT STREET, INTO EXTENSION ROAD, INTO DRUMMOND ROAD, LEFT INTO LORNE STREET, INTO R103, LEFT INTO KEMPS ROAD AND PROCEED TO THE HOSTEL TAXI RANK AND RETURN ALONG THE FORWARD ROUTE IN REVERSE

### 12.10

2202EN2202EN00050203 - ESTCOURT TO KWA-DLAMINI FROM APPROVED TAXI RANK IN KWA-DLAMINI INTO P379 LOADING AND OFFLOADING INTO EMTSHEZI HIGH SCHOOL AND TURN RIGHT INTO P29 NTABAMHLOPHE ROAD, OFFLOADING ONLY, PASS SHAYAMOYA, NEWLANDS, LOCKSLOY AND WEMBEZI, INTO MARTIN ROAD, HELLET ROAD, RICHMOND ROAD, CONNOR STREET, TURN LEFT INTO ALEXANDRA STREET INTO TAXI RANK AND RETURN THE FORWARD ROUTE IN REVERSE.

FROM P29 INTO HARRY MILLER ROAD, SUBWAY ROAD, ALBERT STREET, PHILLIP STREET, ALONG ALEXANDRA STREET INTO TAXI RANK OFFLOADING, LOADING AND RETURN.

FROM P29 INTO HARRY MILLER ROAD, SUBWAY ROAD, ALBERT STREET, PHILLIP STREET, ALONG ALEXANDRA STREET INTO TAXI RANK OFFLOADING, LOADING AND RETURN.

### 2202EN2202EN00050204 - MHUBHENLTO ESTCOURT 12.11

2202EN2202EN00050204 - MHUBHENI TO ESTCOURT
FROM MHUBHENI TAXI RANK INTO D1381 LOADING AND OFFLOADING ALONG THE WAY. PASS GREYSTONE, HILTON FARM, WEMBEZI OFFLOADING
AND TURN RIGHT INTO P29 NTABAMHLOPHE ROAD, OFFLOADING, INTO MARTIN ROAD, HELLET ROAD, RICHMOND ROAD, CONNOR STREET, AND
TURN LEFT INTO ALEXANDRA STREET INTO TAXI RANK AND RETURN ALONG THE FORWARD ROUTE IN REVERSE.
FROM MHUBHENI ALONG P17, DALTON, LOADING AND OFFLOADING ALONG THE WAY, PASS GREYSTONE, BLUE HAZE, INTO P29 NTABAMHLOPHE

ROAD, INTO MARTIN ROAD, HELLET ROAD, CONNOR STREET, AND TURN LEFT INTO ALEXANDRA STREET, INTO TAXI RANK, OFFLOADING, LOADING AND RETURN

FROM P29 INTO HARRY MILLER ROAD, RIGHT INTO SUBWAY ROAD, RIGHT INTO ALBERT STREET, LEFT INTO PHILLIP STREET, INTO ALEXANDRA STREET, INTO THE TAXI RANK AND RETURN.

FROM P29. INTO HARY MILLER ROAD, INTO SUBWAY ROAD,INTO ALBERT STREET INTO PHILLIPS STREET INTO ALEXANDRA STREET INTO TAXI RANK AND RETURN

### 12.12 2202EN2202EN00050205 - MDWEBU TO ESCOURT

FROM APPROVED TAXI RANK IN NDWEBU INTO AND ALONG D1382, LEFT INTO P29, PASS EMTSHEZI HIGH SCHOOL, SHAYAMOYA, NEWLANDS, LOCHSLOY, WEMBEZI, INTO MARTIN ROAD, HELLET ROAD, RICHMOND ROAD, CONNOR STREET, LEFT INTO ALEXANDRA STREET, INTO TAXI RANK AND RETURN ALONG THE FORWARD IN REVERSE

### 12.13 2202EN2202EN00050206 - PHAPHAKHULU TO ESCOURT

FROM APPROVED TAXI RANK IN PHAPHAKHULU INTO SAGITTARIUS AVENUE. PHAPHAKHULUINTO R74. WEENEN ROAD AND LEET TO ESIGODI WENI LOADING AND OFFLOADING AND TURN RIGHT INTO R74, INTO R103, INTO LORNE STREET, INTO HARDING STREET AND TURN RIGHT INTO ALEXANDRA STREET INTO THE TAXI RANK, OFFLOADING, LOADING AND RETURN ALONG THE FORWARD ROUTE IN REVERSE.

### 12.14 2202EN2202EN00050207 - SHAYAMOYA TO ESCOURT

FROM APPROVED TAXI RANK IN KWA-XABA STORE, INTO BOSHI, INTO SHAYAMOYA A, INTO SHAYAMOYA B, RIGHT INTO P29, NTABAMHLOPHE ROAD, LOADING AND OFFLOADING, PASS SHAYAMOYA, NEWLANDS, LOCHSLOY, WEMBEZI, OFFLOADING ONLY, INTO MELLET ROAD, RICHMOND ROAD, CONNOR STREET, INTO ALEXANDRA STREET INTO THE TAXI RANK. OFFLOADING, LOADING AND RETURN ALONG THE FORWARD ROUTE IN REVERSE.

# ALTERNATIVE ROUTE

FROM P29 INTO HARRY MILLER ROAD, SUBWAY ROAD, ALBERT STREET, ALONG ALEXANDRA STREET INTO THE TAXI RANK AND RETURN ALONG THE FORWARD ROUTE IN REVERSE.

# SETTING DOWN AND PICKING UP PASSENGERS:

1.BACON FACTORY ROAD R103 INTO CONNOR STREET INTO ALEXANDRA

STREET INTO TAXI RANK.

2.NARROWTEX INTO LOSKOP ROAD.

3.MASONITE INTO BROOMCLIFFE ROAD.

4 MASONITE INTO BANK BOAD

5.MOSAIC INTO BANK ROAD



LGKZNG43-2023-JAN

**REGION: ALL** 

12.15

2202EN2202EN00050208 - ESTCOURT TO ESTCOURT FROM APPROVED TAXI RANK IN MVUNDLWENI KWANDABA, MHLUNGWINI SCHOOL, A 1416, LOADING AND OFFLOADING INTO EMTSHEZI HIGH SCHOOL, INTO P29, NTABAMHLOPHE ROAD, OFFLOADING ONLY PASS SHAYAMOYA, NEWLANDS, LOCKSLOY, WEMBEZI INTO A MARTIN ROAD, HELLET ROAD, RICHMOND ROAD, CONNOR STREET AND TURN LEFT INTO ALEXANDRA STREET INTO THE TAXI RANK, OFFLOADING AND LOADING AND RETURN ALONG THE FORWARD ROUTE IN REVERSE.

ROM P29 INTO HARRY MILLER ROAD, SUBWAY ROAD, ALBERT STREET ALONG ALEXANDRA STREET, INTO THE TAXI RANK, OFFLOADING, LOADING AND RETURN

2202EN2202EN00050210 - SOBABILI TO ESCOURT

FROM APPROVED TAXI RANK IN SOBABILI, INTO AND ALONG D1241, LEFT INTO P29 NTABAMHLOPHE ROAD LOADING AND OFFLOADING. PASS EMTSHEZI HIGH SCHOOL, SHAYAMOYA, NEWLANDS, LOCHSLOY, WEMBEZI INTO MARTIN ROAD, HELLET ROAD, RICHMOND ROAD, CONNOR STREET, TURN LEFT INTO ALEXANDRA STREET INTO THE TAXI RANK AND RETURN ALONG THE FORWARD ROUTE IN REVERSE.

ALTRERANTIVE ROUTE

FROM P29 INTO HARRY MILLER ROAD, SUBWAY ROAD, ALBERT STREET, PHILLIP STREET ALONG ALEXANDRA STREET INTO THE TAXI RANK AND RETURN

SETTING DOWN AND PICKING UP PASSENGERS:

1.BACON FACTORY ROAD R103 INTO CONNOR STREET INTO ALEXANDRA

STREET INTO TAXI RANK.

2.NARROWTEX INTO LOSKOP ROAD.

3.MASONITE INTO BROOMCLIFFE ROAD.

4.MASONITE INTO BANK ROAD 5.MOSAIC INTO BANK ROAD.

12.17

2202EN2202ER10050185 - ESTCOURT TO BERGVILLE
FROM APPROVED TAXI RANK IN ESCOURT, INTO ALEXANDRA STREET, INTO PHILLIP STREET, INTO ALBERT STREET, INTO LOSKOP ROAD, INTO N3,
INTO R74 BERGILLE, INTO R600, INTO BERGVILLE TAXI RANK. OFFLOAD, LOADING AND RETURN ALONG FORWARD ROUTE IN REVERSE. 6.1
ALTERANTIVE ROUTE FROM APPROVED TAXI RANK IN ESCOURT, INTO ALEXANDRA STREET, INTO BROOMCLIFFE ROAD, TURN RIGHT TO LOSKOP
ROAD INTO P10 PASS LOSKOP, TURN RIGHT INTO R600, TURN LEFT INTO R74, TURN RIGHT INTO WEST STREET, INTO BERGVILLE TAXI RANK
OFFLOAD, LOADING AND RETURN ALONG FORWARD ROUTE IN REVERSE.

12.18

2202EN2203BL10050215 - ESTCOURT TO ZWELISHA: FROM APPROVED TAXI RANK IN ZWELITSHA LOCATION AND TURN LEFT INTO P29 NTABAMHLOPHE ROAD LOADING AND OFFLOADING ALONG THE WAY. UP TO WEMBEZI, PROCEED ALONG P29, INTO MARTIN ROAD, HELLET ROAD, RICHMOND ROAD, CONNOR STREET ,TURN INTO ALEXANDRA STREET INTO TAXI RANK AND RETURN ALONG THE FORWARD ROUTE IN REVERSE.

12.19

KZPRERC2796246 - ESTCOURT TO KHWEZI
FROM APPROVED TAXI RANK IN ESTCOURT WITH PASSENGERS TURN RIGHT INTO ALEXANDRA STREET CROSSING ROBOTS TURN RIGHT PATERSON
STREET, LEFT INTO ALBERT STREET DROP/PICK ALONG LEFT LORNE STREET CROSSING THE BRIDGE DROP/PICK PROCEED, TURN LEFT KEMPS
ROAD, PROCEED STRAIGHT THEN RIGHT UNNAMED ROAD TO KHWEZI DROPPING OFF PASSENGERS AND PICKING UP PASSENGERS ALONG ROAD IN
REVERSE ROUTES TO ESTCOURT TAXI RANK.
ALTERNATIVE BACKWARD ROUTE:
FROM KHWEZI UNNAMED ROADS WITH PASSENGERS INTO LEFT KEMPS ROAD, TURN RIGHT R103 CROSSING THE BRIDGE BECOMES LORNE STREET
STRAIGHT TILL HARDING STREET LEFT ALBERT STREET RIGHT PHILIP STREET THEN RIGHT INTO APPROVED TAXI RANK IN ESTCOURT
DROPPING/PICKING PASSENGERS.



LGKZNG43-2023-JAN

**REGION: ALL** 

Application Number: APP0149215 1)

3) Applicant: B MBHELE ID NO. 8303121340087

Association: ESTCOURT DISTRICT TAXI ASSOCIATION

Existing Licence Holder: NOT APPLICABLE 5)

**ID NO.** NOT APPLICABLE

**ESTCOURT** 

Applicant Address:

.O BOX 1718

**Existing Licence Holder Address:** 6)

NOT APPLICABLE

Type of application: NEW OPERATING LICENCE 7)

Vehicle Type: MINIBUS 9) Region: UTHUKELA

10)

2)

4)

8) **Operating Licence Number: NOTAVAILABLE** 

Gazette Number: LGKZNG43-2023-JAN

1 X 15 (SEATED) + 0 (STANDING)

11) 12.1 2202EK2202EN00050211 - WEMBEZI TO ESCOURT

> FROM APPROVED TAXI RANK IN WEMBEZI TO APPROVED TAXI RANK IN ESCOURT AND WEMBEZI RANK, INTO LONGHOMES, MAHHASHINI, KHWEZI, V. Q. DEPO, FIVE ROOM, NKWEZELA, TURN LEFT TO LOCKSLOY, NEWLANDS, LOADING AND OFFLOADING AND TURN INTO C SECTION LOADING AND OFFLOADING TURN RIGHT INTO P29 NTABAMHLOPHE ROAD INTO MARTIN ROAD, HELLET ROAD, CONNOR STREET AND TURN LEFT INTO ALEXANDRA STREET INTO TAXI RANK, OFFLOADING AND LOADING AND RETURN ALONG THE FORWARD ROUTE IN REVERSE.

ALTERNATIVE ROUTE

FROM P29 NTABAMHLOPHE ROAD, INTO HARRY MILLER ROAD, SUBWAY ROAD, ALBERT STREET, PHILLIP STREET, AND TURN RIGHT INTO ALEXANDRA STREET INTO TAXI RANK. OFFLOADING, LOADING AND RETURN THE FORWARD ROUTE IN REVERSE.

SETTING DOWN AND PICKING UP PASSENGERS:

1. BACON FACTORY ROAD R103 INTO CONNOR STREET INTO ALEXANDRA STREET INTO TAXI RANK.

- 2. NARROWTEX INTO LOSKOP ROAD.
  3. MASONITE INTO BROOMCLIFFE ROAD.
  4. MASONITE INTO BANK ROAD.

- 5. MOSAIC INTO BANK ROAD.

2202EN2202DR10050199 - HLATHIKHULU TO MOOI RIVER 12.2

> FROM HLATHIKHULU TAXI RANK, INTO P169, PROCEED TO P1-7, INTO K. P. X. 0088 MOOI RIVER TAXI RANK AND RETURN ALONG THE FORWARD ROUTE IN REVERSE.

12.3 2202EN2202EN00050177 - CHARTER: FROM ESTCOURT TAXI RANK TO POINT WITHIN THE PROVINCE KZN ONLY. NO PICKING OR SETTING DOWN OF PASSENGERS EN ROUTE.

12.4

2202EN2202EN00050181 - CORNFIELDS TO ESCOURT FROM APPROVED TAXI RANK IN CORNFIELDS ALONG D489 LEFT INTO R74, LEFT INTO R103, INTO LORNE STREET, INTO HARDING STREET, INTO ALEXANDRA STREET TO APPROVED TAXI RANK IN ALEXANDRA STREET AND RETURN ALONG THE FORWARD ROUTE IN REVERSE (SUBJECT TO RESTRICTION NUMBER 5, PICKING UP AND SETTING DOWN ENROUTE).

ALTERNATIVE ROUTE

FROM APPROVED TAXI RANK IN FRERE, TURN RIGHT INTO R103, INTO LORNE STREET, INTO HARDING STREET, TURN INTO ALEXANDRA STREET INTO APPROVED TAXI RANK IN ALEXANDRA STREET AND RETURN ALONG FORWARD ROUTE IN REVERSE.
SETTING DOWN AND PICKING UP PASSENGERS.

- 1. BACON FACTORY ROAD R103 INTO CONNOR STREET INTO ALEXANDRA STREET INTO TAXI RANK. 2. NARROWTEX INTO LOSKOP ROAD.
- 3. MASONITE INTO BROOMCLIFFE ROAD.
- MASONITE INTO BANK ROAD. 5. MOSAIC INTO BANK ROAD.

12.5

2202EN2002EN20050182 - DUTCH GOODHOME - ESTCOURT
FROM APPROVED TAXI RANK IN D1246, DUTCH GOODHOME TURN RIGHT TO P29 LOADING TOWARDS ESCOURT PASS UMTSHEZI HIGH SCHOOL,
PROCEED ALONG P29 OFFLOADING, PASS SHAYAMOYA, NEWLANDS, LOCKSLOY, WEMBEZI TOWNSHIP ALONG P29 INTO MARTIN ROAD, HELLET
ROAD, RICHMOND ROAD, CONNOR STREET, TURN LEFT TO ALEXANDRA STREET INTO TAXI RANK OFFLOAD AND LOAD AND RETURN ALONG FORWARD ROUTE IN REVERSE.

ALTERNATIVE ROUTE

FROM P29 INTO HARRY MILLER ROAD, ALBERT STREET, INTO PHILLIP STREET AND ALONG ALEXANDRA STREET, INTO TAXI RANK.

2202EN2202EN00050183 - ESTCOURT TO MABHALONINI 12.6

FROM APPROVED TAXI RANK IN MABHALONINI, INTO AND ALONG R103, INTO DRUMMOND ROAD, LEFT INTO ALBERT STREET, RIGHT INTO PHILLIP STREET, INTO ALEXANDRA STREET, INTO ALEXANDRA STREET TAXI RANK AND RETURN ALONG THE FORWARD ROUTE IN REVERSE.

12.7 2202FN2202FN00050184 - FSIGODI WENI TO ESTCOURT

ZZUZZINZZUZZINUUSU 164 - ESIGODLWENI TO STOUDNI FROM APPROVED TAXI RANK IN ESIGODLWENI, INTO R17, INTO AND ALONG R103, INTO LORNE STREET, INTO HARDING STREET, INTO ALEXANDRA STREET, INTO ALEXANDRA TAXI RANK AND RETURN ALONG FORWARD ROUTE IN REVERSE.

12.8 2202EN2202EN00050196 - ESTCOURT - WEENEN

> FROM APPROVED TAXI RANK IN ESCOURT, ALEXANDRA STREET TO HARDING STREET, RIGHT INTO ALBERT STREET, INTO DRUMMOND STREET, INTO R103 TURN RIGHT INTO R74 (WEENEN), ENTER WEENEN INTO ADRIES PRETORIOUS STREET, INTO BELL STREET, JOIN VALLEY STREET, ENTER TAXI RANK OFFLOADING, LOADING AND RETURN ALONG FORWARD ROUTE ON REVERSE.



LGKZNG43-2023-JAN

**REGION: ALL** 

### 12.9 2202EN2202EN00050197 - GCINUSIZI TO ESCOURT

FROM APPROVED TAXI RANK IN KWA-GCINUSIZI TURN RIGHT INTO P29. LOADING AND OFFLOADING TOWARDS ESCOURT PASS MTSHEZI HIGH SCHOOL, PROCEED ALONG P29 INTO MARTIN ROAD, INTO HELLET ROAD, INTO CONNOR STREET, LEFT INTO ALEXANDRA STREET, INTO TAXI RANK AND RETURN ALONG THE FORWARD ROUTE IN REVERSE.

FROM P29 LEFT INTO HARRY MILLER ROAD, RIGHT INTO SUBWAY ROAD, RIGHT INTO ALBERT STREET, LEFT INTO PHILLIP STREET INTO ALEXANDRA STREET TAXI RANK AND RETURN ALONG FORWARD ROTE IN REVERSE

SETTING DOWN AND PICKING UP PASSENGERS:

- 1. BACON FACTORY ROAD R103 INTO CONNOR STREET INTO ALEXANDRA STREET INTO TAXI RANK.
- 2. NARROWTEX INTO LOSKOP ROAD
- 3. MASONITE INTO BROOMCLIFFE ROAD; 4. MOSAIC INTO BANK ROAD.

#### 2202FN2202FN00050198 - HLATHIKHULU TO ESCOURT 12.10

FROM APPROVED TAXI RANK IN HLATHIKHULU INTO C1326, INTO P391, ALONG D1240, PROCEED ALONG P28-9 VIA NHLALAKAHLE NTABAMHLOPHE POLICE STATION, TURN TO P29 LOADING ALONG THE ROUTE UP DUTCH GOODHOME, OFFLOADING ONLY ALONG P29 INTO MARTIN ROAD, HELLET ROAD, RICHMOND ROAD, CONNOR STREET, TURN LET INTO ALEXANDRA STREET INTO TAXI RANK ESCOURT AND RETURN ALONG FORWARD ROUTE IN REVERSE

FROM APPROVED TAXI RANK IN HLATHIKHULU P170, INTO R103, INTO DRUMMOND ROAD, INTO ALBERT STREET INTO HARDING STREET, INTO ALEXANDRA STREET RANK ESCOURT, DIRECT AND RETURN .

FROM APPROVED TAXI RANK IN HLATHIKHULU P171 INTO R103, INTO P29, HARRY MILLER ROAD, SUBWAY ROAD, ALBERT STREET, PHILLIP STREET, ALONG ALEXANDRA STREET INTO TAXI RANK ESCOURT AND RETURN.

OTTOM APPROVED TAXI RANK IN HLATHIKHULU INTO P28 JOIN P379, PASSING KWADLAMINI, KWANDABA, JOIN P29, PROCEED TO HARRY MILLER ROAD, SUBWAY ROAD, INTO ALBERT STREET, PHILLIP STREET, ALEXANDRA STREET, INTO TAXI RANK ESCOURT. OFFLOADING, LOADING AND RETURN

SETTING DOWN AND PICKING UP PASSENGERS:

- BACON FACTORY ROAD R103 INTO CONNOR STREET INTO ALEXANDRA STREET INTO TAXI RANK.
- NARROWTEX INTO LOSKOP ROAD;
  MASONITE INTO BROOMCLIFFE ROAD;
  MASONITE INTO BANK ROAD; AND
- 5. MOSAIC INTO BANK ROAD.

### 12.11 2202EN2202EN00050201 - ESCOURT HOSTEL TO ESCOURT

FROM ESCOURT TAXI RANK INTO ALEXANDRA STREET, RIGHT INTO HARDING STREET, LEFT INTO ALBERT STREET, INTO EXTENSION ROAD, INTO DRUMMOND ROAD, LEFT INTO LORNE STREET, INTO R103, LEFT INTO KEMPS ROAD AND PROCEED TO THE HOSTEL TAXI RANK AND RETURN ALONG THE FORWARD ROUTE IN REVERSE

# 12.12

2202EN2202EN00050203 - ESTCOURT TO KWA-DLAMINI FROM APPROVED TAXI RANK IN KWA-DLAMINI INTO P379 LOADING AND OFFLOADING INTO EMTSHEZI HIGH SCHOOL AND TURN RIGHT INTO P29 NTABAMHLOPHE ROAD, OFFLOADING ONLY, PASS SHAYAMOYA, NEWLANDS, LOCKSLOY AND WEMBEZI, INTO MARTIN ROAD, HELLET ROAD, RICHMOND ROAD, CONNOR STREET, TURN LEFT INTO ALEXANDRA STREET INTO TAXI RANK AND RETURN THE FORWARD ROUTE IN REVERSE.

FROM P29 INTO HARRY MILLER ROAD, SUBWAY ROAD, ALBERT STREET, PHILLIP STREET, ALONG ALEXANDRA STREET INTO TAXI RANK

FROM P29 INTO HARRY MILLER ROAD, SUBWAY ROAD, ALBERT STREET, PHILLIP STREET, ALONG ALEXANDRA STREET INTO TAXI RANK OFFLOADING, LOADING AND RETURN.

### 2202EN2202EN00050204 - MHUBHENI TO ESTCOURT 12.13

22/02/EN/20/2EN/20/2042- MHUBBHENI TO ESTOUDHI FROM MHUBHENI TAXI RANK INTO D1381 LOADING AND OFFLOADING ALONG THE WAY. PASS GREYSTONE, HILTON FARM, WEMBEZI OFFLOADING AND TURN RIGHT INTO P29 NTABAMHLOPHE ROAD, OFFLOADING, INTO MARTIN ROAD, HELLET ROAD, RICHMOND ROAD, CONNOR STREET, AND TURN LEFT INTO ALEXANDRA STREET INTO TAXI RANK AND RETURN ALONG THE FORWARD ROUTE IN REVERSE. FROM MHUBHENI ALONG P17, DALTON, LOADING AND OFFLOADING ALONG THE WAY, PASS GREYSTONE, BLUE HAZE, INTO P29 NTABAMHLOPHE

THEM MIT IN ALONG 117, DALTON, LOADING AND OFFLOADING ALONG THE WAY, PASS GREYSTONE, BLUE HAZE, INTO P29 NTABAMHLOPHE ROAD, INTO MARTIN ROAD, HELLET ROAD, CONNOR STREET, AND TURN LEFT INTO ALEXANDRA STREET, INTO TAXI RANK, OFFLOADING, LOADING AND RETURN.

FROM P29 INTO HARRY MILLER ROAD, RIGHT INTO SUBWAY ROAD, RIGHT INTO ALBERT STREET, LEFT INTO PHILLIP STREET, INTO ALEXANDRA STREET, INTO THE TAXI RANK AND RETURN.

FROM P29. INTO HARY MILLER ROAD, INTO SUBWAY ROAD,INTO ALBERT STREET INTO PHILLIPS STREET INTO ALEXANDRA STREET INTO TAXI RANK

### 12.14 2202EN2202EN00050205 - MDWEBU TO ESCOURT

FROM APPROVED TAXI RANK IN NDWEBU INTO AND ALONG D1382, LEFT INTO P29, PASS EMTSHEZI HIGH SCHOOL, SHAYAMOYA, NEWLANDS, LOCHSLOY, WEMBEZI, INTO MARTIN ROAD, HELLET ROAD, RICHMOND ROAD, CONNOR STREET, LEFT INTO ALEXANDRA STREET, INTO TAXI RANK AND RETURN ALONG THE FORWARD IN REVERSE.

### 12.15 2202EN2202EN00050206 - PHAPHAKHULU TO ESCOURT

FROM APPROVED TAXI RANK IN PHAPHAKHULU, INTO SAGITTARIUS AVENUE, PHAPHAKHULU INTO R74, WEENEN ROAD AND LEFT TO ESIGODLWENI, LOADING AND OFFLOADING AND TURN RIGHT INTO R74, INTO R103, INTO LORNE STREET, INTO HARDING STREET AND TURN RIGHT INTO ALEXANDRA STREET INTO THE TAXI RANK, OFFLOADING, LOADING AND RETURN ALONG THE FORWARD ROUTE IN REVERSE.



LGKZNG43-2023-JAN

**REGION: ALL** 

### 2202EN2202EN00050207 - SHAYAMOYA TO ESCOURT. 12.16

FROM APPROVED TAXI RANK IN KWA-XABA STORE, INTO BOSHI, INTO SHAYAMOYA A, INTO SHAYAMOYA B , RIGHT INTO P29, NTABAMHLOPHE ROAD, LOADING AND OFFLOADING, PASS SHAYAMOYA, NEWLANDS, LOCHSLOY, WEMBEZI, OFFLOADING ONLY, INTO MARTIN ROAD, INTO HELLET ROAD, RICHMOND ROAD, CONNOR STREET, INTO ALEXANDRA STREET INTO THE TAXI RANK. OFFLOADING, LOADING AND RETURN ALONG THE FORWARD ROUTE IN REVERSE.

FROM P29 INTO HARRY MILLER ROAD, SUBWAY ROAD, ALBERT STREET, ALONG ALEXANDRA STREET INTO THE TAXI RANK AND RETURN ALONG THE FORWARD ROUTE IN REVERSE.

SETTING DOWN AND PICKING UP PASSENGERS:

1.BACON FACTORY ROAD R103 INTO CONNOR STREET INTO ALEXANDRA STREET INTO TAXI RANK.

2.NARROWTEX INTO LOSKOP ROAD.

3.MASONITE INTO BROOMCLIFFE ROAD.

4.MASONITE INTO BANK ROAD. 5.MOSAIC INTO BANK ROAD.

### 12.17 2202EN2202EN00050208 - ESTCOURT TO ESTCOURT

ZZOZENIZZOZENOU030208 - ESTOUGHT TO ESTOUGHT TO ESTOUGHT TO FROM APPROVED TAXI RANK IN MYUNDLWENI KWANDABA, MHLUNGWINI SCHOOL, A 1416, LOADING AND OFFLOADING INTO EMTSHEZI HIGH SCHOOL, INTO P29, NTABAMHLOPHE ROAD, OFFLOADING ONLY PASS SHAYAMOYA, NEWLANDS, LOCKSLOY, WEMBEZI INTO A MARTIN ROAD, HELLET ROAD, RICHMOND ROAD, CONNOR STREET AND TURN LEFT INTO ALEXANDRA STREET INTO THE TAXI RANK, OFFLOADING AND LOADING AND RETURN ALONG THE FORWARD ROUTE IN REVERSE

### ALTERNATIVE

INTO HARRY MILLER ROAD, SUBWAY ROAD, ALBERT STREET ALONG ALEXANDRA STREET, INTO THE TAXI RANK, OFFLOADING, LOADING FROM P29 INT AND RETURN.

#### 12.18 2202EN2202EN00050210 - SOBABILI TO ESCOURT

FROM APPROVED TAXI RANK IN SOBABILI, INTO AND ALONG D1241, LEFT INTO P29 NTABAMHLOPHE ROAD LOADING AND OFFLOADING. PASS EMTSHEZI HIGH SCHOOL, SHAYAMOYA, NEWLANDS, LOCHSLOY, WEMBEZI INTO MARTIN ROAD, HELLET ROAD, RICHMOND ROAD, CONNOR STREET, TURN LEFT INTO ALEXANDRA STREET INTO THE TAXI RANK AND RETURN ALONG THE FORWARD ROUTE IN REVERSE

### ALTRERANTIVE ROUTE

FROM P29 INTO HARRY MILLER ROAD, SUBWAY ROAD, ALBERT STREET, PHILLIP STREET ALONG ALEXANDRA STREET INTO THE TAXI RANK AND RETURN

SETTING DOWN AND PICKING UP PASSENGERS:

1.BACON FACTORY ROAD R103 INTO CONNOR STREET INTO ALEXANDRA

STREET INTO TAXI RANK.

2.NARROWTEX INTO LOSKOP ROAD.

3.MASONITE INTO BROOMCLIFFE ROAD.

4 MASONITE INTO BANK BOAD

5.MOSAIC INTO BANK ROAD.

### 2202EN2203BL10050215 - ESTCOURT TO ZWELISHA: 12.19

FROM APPROVED TAXI RANK IN ZWELITSHA LOCATION AND TURN LEFT INTO P29 NTABAMHLOPHE ROAD LOADING AND OFFLOADING ALONG THE WAY. UP TO WEMBEZI, PROCEED ALONG P29, INTO MARTIN ROAD, HELLET ROAD, RICHMOND ROAD, CONNOR STREET, TURN INTO ALEXANDRA STREET INTO TAXI RANK AND RETURN ALONG THE FORWARD ROUTE IN REVERSE.

# 12.20

KZPRERC2796246 - ESTCOURT TO KHWEZI FROM APPROVED TAXI RANK IN ESTCOURT WITH PASSENGERS TURN RIGHT INTO ALEXANDRA STREET CROSSING ROBOTS TURN RIGHT PATERSON STREET, LEFT INTO ALBERT STREET DROP/PICK ALONG LEFT LORNE STREET CROSSING THE BRIDGE DROP/PICK PROCEED, TURN LEFT KEMPS ROAD, PROCEED STRAIGHT THEN RIGHT UNNAMED ROAD TO KHWEZI DROPPING OFF PASSENGERS AND PICKING UP PASSENGERS ALONG ROAD IN REVERSE ROUTES TO ESTCOURT TAXI RANK. ALTERNATIVE BACKWARD ROUTE:

ARCHIVATIVE DOCUMENT TO THE PASSENGERS INTO LEFT KEMPS ROAD, TURN RIGHT R103 CROSSING THE BRIDGE BECOMES LORNE STREET STRAIGHT TILL HARDING STREET LEFT ALBERT STREET RIGHT PHILIP STREET THEN RIGHT INTO APPROVED TAXI RANK IN ESTCOURT DROPPING/PICKING PASSENGERS.



LGKZNG43-2023-JAN

**REGION: ALL** 

Gazette Number: LGKZNG43-2023-JAN

**Existing Licence Holder Address:** 

1 X 15 (SEATED) + 0 (STANDING)

**Operating Licence Number: NOTAVAILABLE** 

Applicant Address:

NOT APPLICABLE

ESTCOURT

Application Number: APP0149216 1)

3) Applicant: A SITHOLE ID NO. 5904100724085

Association: ESTCOURT DISTRICT TAXI ASSOCIATION

**Existing Licence Holder:** NOT APPLICABLE **ID NO.** NOT APPLICABLE 5)

Type of application: NEW OPERATING LICENCE 7)

Vehicle Type: MINIBUS 9)

Region: UTHUKELA 11)

12.1

2202EK2202EN00050211 - WEMBEZI TO ESCOURT

FROM APPROVED TAXI RANK IN WEMBEZI TO APPROVED TAXI RANK IN ESCOURT AND WEMBEZI RANK, INTO LONGHOMES, MAHHASHINI, KHWEZI, V. Q. DEPO, FIVE ROOM, NKWEZELA, TURN LEFT TO LOCKSLOY, NEWLANDS, LOADING AND OFFLOADING AND TURN INTO C SECTION LOADING AND OFFLOADING TURN RIGHT INTO P29 NTABAMHLOPHE ROAD INTO MARTIN ROAD, HELLET ROAD, CONNOR STREET AND TURN LEFT INTO ALEXANDRA STREET INTO TAXI RANK, OFFLOADING AND LOADING AND RETURN ALONG THE FORWARD ROUTE IN REVERSE.

2)

4)

6)

8)

10)

ALTERNATIVE ROUTE

FROM P29 NTABAMHLOPHE ROAD, INTO HARRY MILLER ROAD, SUBWAY ROAD, ALBERT STREET, PHILLIP STREET, AND TURN RIGHT INTO ALEXANDRA STREET INTO TAXI RANK. OFFLOADING, LOADING AND RETURN THE FORWARD ROUTE IN REVERSE.

SETTING DOWN AND PICKING UP PASSENGERS:

1. BACON FACTORY ROAD R103 INTO CONNOR STREET INTO ALEXANDRA STREET INTO TAXI RANK.

NARROWTEX INTO LOSKOP ROAD. MASONITE INTO BROOMCLIFFE ROAD. MASONITE INTO BANK ROAD.

MOSAIC INTO BANK ROAD

12.2 2202EN2202DR10050199 - HLATHIKHULU TO MOOI RIVER

> FROM HLATHIKHULU TAXI RANK, INTO P169, PROCEED TO P1-7, INTO K. P. X. 0088 MOOI RIVER TAXI RANK AND RETURN ALONG THE FORWARD ROUTE IN REVERSE

12.3 2202EN2202EN00050177 - CHARTER: FROM ESTCOURT TAXI RANK TO POINT WITHIN THE PROVINCE KZN ONLY. NO PICKING OR SETTING DOWN OF

2202EN2202EN00050181 - CORNFIELDS TO ESCOURT 12.4

FROM APPROVED TAXI RANK IN CORNFIELDS ALONG D489 LEFT INTO R74, LEFT INTO R103, INTO LORNE STREET, INTO HARDING STREET, INTO ALEXANDRA STREET TO APPROVED TAXI RANK IN ALEXANDRA STREET AND RETURN ALONG THE FORWARD ROUTE IN REVERSE (SUBJECT TO RESTRICTION NUMBER 5, PICKING UP AND SETTING DOWN ENROUTE).

FROM APPROVED TAXI RANK IN FRERE, TURN RIGHT INTO R103, INTO LORNE STREET, INTO HARDING STREET, TURN INTO ALEXANDRA STREET INTO PROM APPROVED TAXI HANK IN FRERE, TURN RIGHT INTO HIGS, INTO LORNE STREET, INTO HARDINI
APPROVED TAXI RANK IN ALEXANDRA STREET AND RETURN ALONG FORWARD ROUTE IN REVERSE.
SETTING DOWN AND PICKING UP PASSENGERS.

1. BACON FACTORY ROAD R103 INTO CONNOR STREET INTO ALEXANDRA STREET INTO TAXI RANK.

2. NARROWTEX INTO LOSKOP ROAD.

3. MASONITE INTO BROOMCLIFFE ROAD.

4. MASONITE INTO BANK ROAD.

5. MOSAIC INTO BANK ROAD.

12.5

2202EN2202EN00050182 - DUTCH GOODHOME - ESTCOURT FROM APPROVED TAXI RANK IN D1246, DUTCH GOODHOME TURN RIGHT TO P29 LOADING TOWARDS ESCOURT PASS UMTSHEZI HIGH SCHOOL, PROCEED ALONG P29 OFFLOADING, PASS SHAYAMOYA, NEWLANDS, LOCKSLOY, WEMBEZI TOWNSHIP ALONG P29 INTO MARTIN ROAD, HELLET ROAD, RICHMOND ROAD, CONNOR STREET, TURN LEFT TO ALEXANDRA STREET INTO TAXI RANK OFFLOAD AND LOAD AND RETURN ALONG FORWARD ROUTE IN REVERSE.

ALTERNATIVE ROUTE

FROM P29 INTO HARRY MILLER ROAD, ALBERT STREET, INTO PHILLIP STREET AND ALONG ALEXANDRA STREET, INTO TAXI RANK

2202EN2202EN00050183 - ESTCOURT TO MABHALONINI 12.6

FROM APPROVED TAXI RANK IN MABHALONINI, INTO AND ALONG R103, INTO DRUMMOND ROAD, LEFT INTO ALBERT STREET, RIGHT INTO PHILLIP STREET, INTO ALEXANDRA STREET, INTO ALEXANDRA STREET TAXI RANK AND RETURN ALONG THE FORWARD ROUTE IN REVERSE.

12.7 2202EN2202EN00050184 - ESIGODLWENI TO ESTCOURT

22/02EN/20/2EN/00/0344 - ESIGUDLWENI 10 ESTGUDHT FROM APPROVED TAXI RANK IN ESIGODLWENI, INTO R17, INTO AND ALONG R103, INTO LORNE STREET, INTO HARDING STREET, INTO ALEXANDRA STREET, INTO ALEXANDRA TAXI RANK AND RETURN ALONG FORWARD ROUTE IN REVERSE.



LGKZNG43-2023-JAN

**REGION: ALL** 

### 12.8 2202EN2202EN00050198 - HLATHIKHULU TO ESCOURT

FROM APPROVED TAXI RANK IN HLATHIKHULU INTO C1326, INTO P391, ALONG D1240, PROCEED ALONG P28-9 VIA NHLALAKAHLE NTABAMHLOPHE POLICE STATION, TURN TO P29 LOADING ALONG THE ROUTE UP DUTCH GOODHOME, OFFLOADING ONLY ALONG P29 INTO MARTIN ROAD, HELLET ROAD, RICHMOND ROAD, CONNOR STREET, TURN LET INTO ALEXANDRA STREET INTO TAXI RANK ESCOURT AND RETURN ALONG FORWARD ROUTE IN REVERSE.

SROM APPROVED TAXI RANK IN HLATHIKHULU P170, INTO R103, INTO DRUMMOND ROAD, INTO ALBERT STREET INTO HARDING STREET, INTO ALEXANDRA STREET RANK ESCOURT, DIRECT AND RETURN

ONION TROM APPROVED TAXI RANK IN HLATHIKHULU P171 INTO R103, INTO P29, HARRY MILLER ROAD, SUBWAY ROAD, ALBERT STREET, PHILLIP STREET, ALONG ALEXANDRA STREET INTO TAXI RANK ESCOURT AND RETURN.

FROM APPROVED TAXI RANK IN HLATHIKHULU INTO P28 JOIN P379, PASSING KWADLAMINI, KWANDABA, JOIN P29, PROCEED TO HARRY MILLER ROAD, SUBWAY ROAD, INTO ALBERT STREET, PHILLIP STREET, ALEXANDRA STREET, INTO TAXI RANK ESCOURT. OFFLOADING, LOADING AND RETURN.

SETTING DOWN AND PICKING UP PASSENGERS:

- 1. BACON FACTORY ROAD R103 INTO CONNOR STREET INTO ALEXANDRA STREET INTO TAXI RANK.
- 2. NARROWTEX INTO LOSKOP ROAD; 3. MASONITE INTO BROOMCLIFFE ROAD; 4. MASONITE INTO BANK ROAD; AND
- MOSAIC INTO BANK ROAD.

### 12.9 2202EN2202EN00050201 - ESCOURT HOSTEL TO ESCOURT

FROM ESCOURT TAXI RANK INTO ALEXANDRA STREET, RIGHT INTO HARDING STREET, LEFT INTO ALBERT STREET, INTO EXTENSION ROAD, INTO DRUMMOND ROAD, LEFT INTO LORNE STREET, INTO R103, LEFT INTO KEMPS ROAD AND PROCEED TO THE HOSTEL TAXI RANK AND RETURN ALONG THE FORWARD ROUTE IN REVERSE

### 12.10

2202EN2202EN00050203 - ESTCOURT TO KWA-DLAMINI FROM APPROVED TAXI RANK IN KWA-DLAMINI INTO P379 LOADING AND OFFLOADING INTO EMTSHEZI HIGH SCHOOL AND TURN RIGHT INTO P29 NTABAMHLOPHE ROAD, OFFLOADING ONLY, PASS SHAYAMOYA, NEWLANDS, LOCKSLOY AND WEMBEZI, INTO MARTIN ROAD, HELLET ROAD, RICHMOND ROAD, CONNOR STREET, TURN LEFT INTO ALEXANDRA STREET INTO TAXI RANK AND RETURN THE FORWARD ROUTE IN REVERSE.

FROM P29 INTO HARRY MILLER ROAD, SUBWAY ROAD, ALBERT STREET, PHILLIP STREET, ALONG ALEXANDRA STREET INTO TAXI RANK OFFLOADING, LOADING AND RETURN.

FROM P29 INTO HARRY MILLER ROAD, SUBWAY ROAD, ALBERT STREET, PHILLIP STREET, ALONG ALEXANDRA STREET INTO TAXI RANK OFFLOADING, LOADING AND RETURN.

### 2202EN2202EN00050204 - MHUBHENLTO ESTCOURT 12.11

2202EN2202EN00050204 - MHUBHENI TO ESTCOURT FROM MHUBHENI TAXI RANK INTO D1381 LOADING AND OFFLOADING ALONG THE WAY. PASS GREYSTONE, HILTON FARM, WEMBEZI OFFLOADING AND TURN RIGHT INTO P29 NTABAMHLOPHE ROAD, OFFLOADING, INTO MARTIN ROAD, HELLET ROAD, RICHMOND ROAD, CONNOR STREET, AND TURN LEFT INTO ALEXANDRA STREET INTO TAXI RANK AND RETURN ALONG THE FORWARD ROUTE IN REVERSE. FROM MHUBHENI ALONG P17, DALTON, LOADING AND OFFLOADING ALONG THE WAY, PASS GREYSTONE, BLUE HAZE, INTO P29 NTABAMHLOPHE ROAD, INTO MARTIN ROAD, HELLET ROAD, CONNOR STREET, AND TURN LEFT INTO ALEXANDRA STREET, INTO TAXI RANK, OFFLOADING, LOADING

AND RETURN

FROM P29 INTO HARRY MILLER ROAD, RIGHT INTO SUBWAY ROAD, RIGHT INTO ALBERT STREET, LEFT INTO PHILLIP STREET, INTO ALEXANDRA STREET, INTO THE TAXI RANK AND RETURN.

IOM P29. INTO HARY MILLER ROAD, INTO SUBWAY ROAD,INTO ALBERT STREET INTO PHILLIPS STREET INTO ALEXANDRA STREET INTO TAXI RANK

AND RETURN

12.12 2202EN2202EN00050205 - MDWEBU TO ESCOURT

> FROM APPROVED TAXI RANK IN NDWEBU INTO AND ALONG D1382, LEFT INTO P29, PASS EMTSHEZI HIGH SCHOOL, SHAYAMOYA, NEWLANDS, LOCHSLOY, WEMBEZI, INTO MARTIN ROAD, HELLET ROAD, RICHMOND ROAD, CONNOR STREET, LEFT INTO ALEXANDRA STREET, INTO TAXI RANK AND RETURN ALONG THE FORWARD IN REVERSE

### 12.13 2202EN2202EN00050206 - PHAPHAKHULU TO ESCOURT

FROM APPROVED TAXI RANK IN PHAPHAKHULU INTO SAGITTARIUS AVENUE. PHAPHAKHULUINTO R74. WEENEN ROAD AND LEET TO ESIGODI WENI LOADING AND OFFLOADING AND TURN RIGHT INTO R74, INTO R103, INTO LORNE STREET, INTO HARDING STREET AND TURN RIGHT INTO ALEXANDRA STREET INTO THE TAXI RANK, OFFLOADING, LOADING AND RETURN ALONG THE FORWARD ROUTE IN REVERSE.

### 12.14 2202EN2202EN00050207 - SHAYAMOYA TO ESCOURT

FROM APPROVED TAXI RANK IN KWA-XABA STORE, INTO BOSHI, INTO SHAYAMOYA A, INTO SHAYAMOYA B, RIGHT INTO P29, NTABAMHLOPHE ROAD, LOADING AND OFFLOADING, PASS SHAYAMOYA, NEWLANDS, LOCHSLOY, WEMBEZI, OFFLOADING ONLY, INTO MELLET ROAD, RICHMOND ROAD, CONNOR STREET, INTO ALEXANDRA STREET INTO THE TAXI RANK. OFFLOADING, LOADING AND RETURN ALONG THE FORWARD ROUTE IN REVERSE.

# ALTERNATIVE ROUTE

FROM P29 INTO HARRY MILLER ROAD, SUBWAY ROAD, ALBERT STREET, ALONG ALEXANDRA STREET INTO THE TAXI RANK AND RETURN ALONG THE FORWARD ROUTE IN REVERSE.

SETTING DOWN AND PICKING UP PASSENGERS:

1.BACON FACTORY ROAD R103 INTO CONNOR STREET INTO ALEXANDRA

STREET INTO TAXI RANK.

2.NARROWTEX INTO LOSKOP ROAD.

3.MASONITE INTO BROOMCLIFFE ROAD.

4 MASONITE INTO BANK BOAD

5.MOSAIC INTO BANK ROAD



LGKZNG43-2023-JAN

**REGION: ALL** 

12.15

2202EN2202EN00050208 - ESTCOURT TO ESTCOURT FROM APPROVED TAXI RANK IN MYUNDLWENI KWANDABA, MHLUNGWINI SCHOOL, A 1416, LOADING AND OFFLOADING INTO EMTSHEZI HIGH SCHOOL, INTO P29, NTABAMHLOPHE ROAD, OFFLOADING ONLY PASS SHAYAMOYA, NEWLANDS, LOCKSLOY, WEMBEZI INTO A MARTIN ROAD HELLET ROAD, RICHMOND ROAD, CONNOR STREET AND TURN LEFT INTO ALEXANDRA STREET INTO THE TAXI RANK, OFFLOADING AND LOADING AND RETURN ALONG THE FORWARD ROUTE IN REVERSE.

ROM P29 INTO HARRY MILLER ROAD, SUBWAY ROAD, ALBERT STREET ALONG ALEXANDRA STREET, INTO THE TAXI RANK, OFFLOADING, LOADING AND RETURN

2202EN2202EN00050210 - SOBABILI TO ESCOURT

FROM APPROVED TAXI RANK IN SOBABILI, INTO AND ALONG D1241, LEFT INTO P29 NTABAMHLOPHE ROAD LOADING AND OFFLOADING. PASS EMTSHEZI HIGH SCHOOL, SHAYAMOYA, NEWLANDS, LOCHSLOY, WEMBEZI INTO MARTIN ROAD, HELLET ROAD, RICHMOND ROAD, CONNOR STREET, TURN LEFT INTO ALEXANDRA STREET INTO THE TAXI RANK AND RETURN ALONG THE FORWARD ROUTE IN REVERSE

ALTRERANTIVE ROUTE

FROM P29 INTO HARRY MILLER ROAD, SUBWAY ROAD, ALBERT STREET, PHILLIP STREET ALONG ALEXANDRA STREET INTO THE TAXI RANK AND RETURN

SETTING DOWN AND PICKING UP PASSENGERS:

1.BACON FACTORY ROAD R103 INTO CONNOR STREET INTO ALEXANDRA

STREET INTO TAXI RANK.

2.NARROWTEX INTO LOSKOP ROAD.

3.MASONITE INTO BROOMCLIFFE ROAD.

4.MASONITE INTO BANK ROAD 5.MOSAIC INTO BANK ROAD.

12.17

2202EN2202EN00050217 - CONDITIONS/RESTRICTIONS

1. PASSENGERS MAY BE PICKED UP AND / OR SET DOWN ONLY DESIGNATED TAXI RANKS OR TAXI STOPS, WHICH SHALL EXCLUDE BUS STOPS.

2. ON THE INBOUND TRIP TO DURBAN, PIETERMARITZBURG, EMPANGENI, VEREENIGING, VRYHEID, LADYSMITH, QWAQWA, NEWCASTLE, AND JOHANNESBURG NO PASSENGERS MAY BE PICKED UP ENROUTE FROM LEAVING THE MAGISTERIAL OF ESCOURT UNTIL REACHING THE DESTINATION RANK.
3. ON THE RETURN TRIP TO DUNDEE, NO PASSENGERS MAY BE SET DOWN UNTIL REACHING THE MAGISTERIAL DISTRICT OF ESCOURT.

4. ENTRY OR RANKING ON PRIVATE PROPERTY IS NOT PERMITTED WITHOUT THE WRITTEN PERMISSION OF THE LANDLORD, A COPY OF WHICH MUST BE SUPPLIED TO THE BOARD BEFORE UPLIFTING THE OPERATING LICENCE

5. WITHOUT HAVING ENTERED INTO AN AGREEMENT WITH THE OTHER OPERATORS ON A COMMON ROUTE, AS CONTEMPLATED BY SECTION 88 (2)

5. WITHOUT HAVING ENTERED INTO AN AGREEMENT WITH THE OTHER OPERATORS ON A COMMON ROUTE, AS CONTEMPLATED BY SECTION 88 (2) (B) OF ACT 22 OF 2000, PICKING UP OR SETTING DOWN OF PASSENGERS ON SUCH ROUTE IS NOT PERMITTED. A COPY OF SUCH AGREEMENT MUST BE SUPPLIED TO THE BOARD.

6. AT RANKS, WHETHER ON-STREET OR OFF-STREET, ONLY THE TAXIS THAT CAN BE ACCOMMODATED IN THE DEMARCATED AREA MAY OCCUPY THE RANK, EXCESS VEHICLES MUST HOLD ELSEWHERE AT DESIGNATED HOLDING ARREARS.

7. RANK PERMITS OR LETTERS OF AUTHORITY MUST BE PRODUCED WHEN UPLIFTING, IN RESPECT OF ALL RANKS IN MUNICIPAL ARREARS, IN PARTICULAR MAJOR TOWNS AND CITIES AND IN PARTICULAR IN RESPECT OF INTER-PROVINCIAL DESTINATIONS.

8. THE VEHICLE MUST BE COVERED BY MOTOR VEHICLE INSURANCE AS WELL AS PERSONAL LIABILITY INSURANCE.

9. THE ALLOCATION OF ANY ROUTE OR PORTION OF HE ROUTE IS SUBJECT TO THE CONDITION THAT HAS BEEN APPROVED AND ALLOCATED IN GOOD FAITH AND SUCH ROUTE WILL BE INVALID SHOULD IT TRANSPIRE THAT THE ROUTE OR PORTION THEREOF WILL, OR HAS CAUSED CONFLICT DUE TO IT HAVING BEEN APPROVED BASED ON INCORRECT OR FALSE INFORMATION SUPPLIED TO THE BOARD, OR AS A RESULT OF AN ERROR. IN SUCH INSTANCE THE OPERATING LICENCE MUST BE RETURNED TO THE BOARD FOR CORRECTION.

2202EN2203BL10050215 - ESTCOURT TO ZWELISHA: 12.18

FROM APPROVED TAXI RANK IN ZWELITSHA LOCATION AND TURN LEFT INTO P29 NTABAMHLOPHE ROAD LOADING AND OFFLOADING ALONG THE WAY. UP TO WEMBEZI, PROCEED ALONG P29, INTO MARTIN ROAD, HELLET ROAD, RICHMOND ROAD, CONNOR STREET ,TURN INTO ALEXANDRA STREET INTO TAXI RANK AND RETURN ALONG THE FORWARD ROUTE IN REVERSE

12.19

KZPRERC2796246 - ESTCOURT TO KHWEZI FROM APPROVED TAXI RANK IN ESTCOURT WITH PASSENGERS TURN RIGHT INTO ALEXANDRA STREET CROSSING ROBOTS TURN RIGHT PATERSON STREET, LEFT INTO ALBERT STREET DROP/PICK ALONG LEFT LORNE STREET CROSSING THE BRIDGE DROP/PICK PROCEED, TURN LEFT KEMPS ROAD, PROCEED STRAIGHT THEN RIGHT UNNAMED ROAD TO KHWEZI DROPPING OFF PASSENGERS AND PICKING UP PASSENGERS ALONG ROAD IN REVERSE ROUTES TO ESTCOURT TAXI RANK.
ALTERNATIVE BACKWARD ROUTE:

ARCHIVATIVE DOCUMENT TO THE PASSENGERS INTO LEFT KEMPS ROAD, TURN RIGHT R103 CROSSING THE BRIDGE BECOMES LORNE STREET STRAIGHT TILL HARDING STREET LEFT ALBERT STREET RIGHT PHILIP STREET THEN RIGHT INTO APPROVED TAXI RANK IN ESTCOURT DROPPING/PICKING PASSENGERS.



LGKZNG43-2023-JAN

**REGION: ALL** 

**Application Number:** APP0149219

Applicant: SR NGCONGO 3) ID NO. 8209245657084
Association: NOT AVAILABLE

**Existing Licence Holder:** NOT APPLICABLE **ID NO.** NOT APPLICABLE 5)

Type of application: NEW OPERATING LICENCE 7)

Vehicle Type: MINIBUS 9)

Region: UGU-OGWINI 11)

2) Gazette Number: LGKZNG43-2023-JAN

**Applicant Address:** 4) HIBBERDENE

Existing Licence Holder Address: NOT APPLICABLE 6)

Operating Licence Number: NOTAVAILABLE 8)

1 X 15 (SEATED) + 0 (STANDING) 10)

KZPRERC2897039 - SCHOLARS AND THEIR PERSONAL EFFECTS:
NGCONGO RESIDENCE, MTHWALUME TO MERLWOOD SECONDARY SCHOOL
NGCONGO RESIDENCE, MTHWALUME WITH APHUMELELE AND APHELELE, PROCEED TO D954 PICK UP THUBE BHENGU AT HIS GATE, PROCEED TO
D542 PICK-UP OLWETHU NTULI, ASENATHI NTULI AT NTULI'S GATE, PROCEED TO SKHAKHANE'S GATE PICK-UP ZAMA AND NALEDI, PROCEED TO
MAVUNDLA'S GATE PICK-UP LATHITHA AND STHANDIWE, PROCEED TO HIBBERDENE NO 152 AUBREY STREET PICK-UP MAPUKU AND SWAZI SHEZI
THEN JOIN R102 ROAD STRAIGHT TO PORT SHEPSTONE, JOIN N2 HARDING MAIN ROAD AND DROP-OFF AT MERLWOOD SECONDARY SCHOOL. 12.1



LGKZNG43-2023-JAN

**REGION: ALL** 

1) Application Number: APP0149226

Applicant: J SOOKDAHOO 3) ID NO. 6811260098086

Association: NORTHERN SUBURBS TAXI ASSOCIATION

Existing Licence Holder: SC SOOKDAHOO 5)

ID NO. 6610135203081

2) Gazette Number: LGKZNG43-2023-JAN

4) Applicant Address: 131 SIRKHOD ROAD ORIENT HEIGHTS **PIETERMARITZBURG** 3201

**Existing Licence Holder Address:** 6)

131 SIRKHOD ROAD ORIENT HEIGHTS PIETERMARITZBURG 3201

Type of application: DECEASED TRANSFER AND NEW OPERATING 7) LICENCE

9) Vehicle Type: MINIBUS TAXI

Region: UMGUNGUNDLOVU 11)

Operating Licence Number: LGKZN0403000416 8)

10) 1 X 9-16 (SEATED) + 0 (STANDING)

12.1 22068T22068T00053106 - NORTHDALE N0.4 - OLYMPIA WAY TO FREEDOM SQUARE TERMINAL

INBOUND FROM: REGINA/RESERVOIR- NORTHDALE PRIMARY SCHOOL (KPR0017) TO FREEDOM SQUARE TERMINAL NO2-OFF CHURCH (KPC0001).

FROM REGINA, OLYMPIA, DECCAN, BALHAMBRA, NAIDOO, CHOTA MOTALA (OLD GREYTOWN), BHAMBATHA (GREYTOWN), CHURCH.

OUTBOUND FROM: FREEDOM SQUARE TERMINAL NO2 -OFF CHURCH (KPC0001) TO REGINA/RESERVOIR - NORTHDALE PRIMARY SCHOOL

FROM OLD MARKET, LANGALIBALELE (LONGMARKET), MURPHY, CHURCH, BHAMBATHA (GREYTOWN), CHOTA MOTALA (OLD GREYTOWN), NAIDOO, BALHAMBRA, DECCAN, OLYMPIA, REGINA, RESERVOIR, RETURN REGINA.

ALTERNATIVE ROUTING

OUTBOUND A CHURCH, NEW GREYTOWN, OLD GREYTOWN.

RESTRICTIONS

ONLY OFF-LOADING OF PASSENGERS PERMITTED ALONG GREYTOWN ROAD FROM MANCHESTER ROAD TO OLD GREYTOWN ROAD, AND IN OHRTMAN ROAD FROM MANNING AVENUE TO ECHO ROAD. ALONG THIS SECTION OF THE ROUTE, THE LOADING OF PASSENGERS IS NOT PERMITTED.

SECONDARY ROUTES: ALLANDALE: KHAN – OLD GREYTOWN BAIJOO: ALLANDALE – NAIDOO BOSHOP: CHURCH LOOP

CORA : DECCAN \_ LORNELIA

DAPHINE

DAPHINE
DECCAN: JUDITH – OLYMPIA
DRESDA: MARION OLYMPIA
EAST: CHURCH \_ LOOP
EAST: LONGMARKET \_ CHURCH
FALLSWORTH

JUDITH

JUDITH
KHAN: LONGMARKET \_ CHURCH
OLD GREYTOWN: MANCHESTER -NEW GREYTOWN
MANNING: EAST - ORTHMANN
LONGMARKET: MURPHY - EAST
LORNELIA
MAINING: EAST ORTHMANN

MARION

MARTHA : MINERVA – MINERVA

MINERVA

MYSORE : OLD GREYTOWN TULSHI NAIDOO : KHAN – OLD GREYTOWN

NERINA

OLD GREYTOWN : KHAN - BALHAMBRA

OLD GREYTOWN: MANCHESTER – NEW GREYTOWN REGINA : RESEVIOR – KNOLL TULSHI.



LGKZNG43-2023-JAN

**REGION: ALL** 

Application Number: APP0149227 1)

3) Applicant: MR KHOWA ID NO. 7311175583081

Association: ZAMOKUHLE TAXI ASSSOCIATION (PORT SHEPS)

Existing Licence Holder: NOT APPLICABLE 5)

**ID NO.** NOT APPLICABLE

Gazette Number: LGKZNG43-2023-JAN 2)

4) Applicant Address: **PADDOCK** 

**Existing Licence Holder Address:** 6)

NOT APPLICABLE

Type of application: NEW OPERATING LICENCE 7)

Vehicle Type: MINIBUS 9) Region: UGU-OGWINI

11)

8) **Operating Licence Number: NOTAVAILABLE** 

1 X 15 (SEATED) + 0 (STANDING) 10)

KZPRERC2710349 - FROM APPROVED TAXI RANK PORT SHEPSTONE INTO RYDER STREET TURN RIGHT INTO NELSON MANDELA DRIVE PROCEED, TURN RIGHT INTO N2 NO PICK UP ON N2 PROCEED AND TURN RIGHT INTO HLOPHE STREET (R56) PROCEED TUM RIGHT INTO APPROVED TAXI RANK KOKSTAD AND OFF LOAD. 12.1

INBOUND ROUTE:

FROM APPROVED TAXI RANK KOKSTAD TURN LEFT INTO HLOPHE STREET NO PICK UP ON THE ROAD TURN LEFT INTO N2, PROCEED DROP OFF AT MURCHISON, BHOBHOYI, MARBURG TURN LEFT INTO NELSON MANDELA DRIVE TURN LEFT INTO RYDER STREET AND INTO APPROVED TAXI RANK PORT SHEPSTONE AND OFF LOAD.

12.2 KZPRERC2808006 - PORT SHEPSTONE TO DURBAN

FORWARD ROUTE: FROM APPROVED TAXI RANK PORT SHEPSTONE PROCEED ALONG RYDER STREET TURN LEFT INTO DENIS SHEPSTONE STREET AND TURN RIGHT FROM APPROVED TAXI HAIN FORT SHEPS TONE PROCEED ALONG RYDER STREET INTO LEFT INTO DENIS SHEPS TONE STREET AND TORN RIGHT INTO ORDINES STREET PROCECED AND TURN RIGHT INTO AIKEN STREET JOIN R102 NORTH, PROCEED ALONG R102 AFTER MHLUNGWA BRIDGE TURN RIGHT TO JOIN N2, PROCEED ALONG AND PASS SCOTTBURGH, PASS UMKOMAAS, PASS AMANZIMTOTI AND TURN LEFT INTO M4, PROCEED ALONG N2 AND TURN LEFT INTO M4 OR TURN LEFT INTO JOINER ROAD, PROCEED AND OFF-LOAD AT ISIPINGO, REUNION, MEGA CITY, WEMA AND PROCEED ALONG ANF TURN RIGHT INTO HIMALAYA ROAD AND TURN LEFT JOIN M4 PROCEED ALONG M4 AND CROSS SMITH (ANTON LEMBEDE STREET), CROSS WEST STREET (DR PIXLEY KASEME) AND JOIN BROOK STREET, PROCEED TO RANK 61A ON BROOK STREET OFF-LOAD PASSENGERS. RETURN BOUTE

HE IUNN HOUTE:
FROM APPROVED TAXI RANK 61A BROOK STREET PROCEED AND JOIN WEST STREET (DR PIXLEY KASEME) AND PROCEED TURN RIGHT INTO BROAD
STREET AND TURN RIGHT INTO SMITH STREET (ANTON LEMBEDE) PROCEED TURN LEFT TO M4 SOUTH PROCEED AND JOIN N2 SOUTH, PROCEED
ALONG N2 PASS UMTHWALUME, PROCEED TURN LEFT INTO R102, PROCEED PASS HIBBERDENE PROCEED ALONG R102 TURN RIGHT INTO AIKEN
STREET LEFT INTO CONNOR STREET AND TURN RIGHT INTO REYNOLD STREET TURN LEFT INTO DENIS SHEPSTONE TURN RIGHT INTO RYDER
STREET, PROCEED TO APPROVED TAXI RANK PORT SHEPSTONE. NO PICK-UPS ON THE ROAD BEFORE DESTINATION.

12.3 KZPRERC2808055 - PORT SHEPSTONE TO UMTATA

FORWARD ROUTE

FROM PORT SHEPSTONE TAXI RANK TURN RIGHT INTO MANDELA DRIVE, PROCEED AND TURN RIGHT INTO N2, PROCEED ALONG PASS IZINGOLWENI, HARDING, LEFT INTO N2 PASS KOKSTAD, PASS MT AYLIFF, QUMBU, TSOLO, MT FRERE PROCEED TO UMTATA INTO MADEIRA STREET RIGHT INTO UMTATA TAXI RANK.

RELOWN.
FROM APPROVED TAXI RANK IN UMTATA TURN LEFT INTO MADEIRA STREET TURN RIGHT INTO N2 PROCEED ALONG N2 PASS MOUNT FRERE,
TSOLO, QUMBU, MT AYLIFF, KOKSTAD, HARDING, IZINGOLWENI, MURCHISTON, BOBOYI AND PROCEED, TURN LETT INTO MANDELA DRIVE, PROCEED
AND TURN LEFT INTO RYDER STREET INTO APPROVED TAXI RANK IN PORT SHEPSTONE AND OFF-LOAD.

KZPRERC2808104 - PORT SHEPSTONE TO JOHANNESBURG FORWARD ROUTE:

FROM APPROVED TAXI RANK IN PORT SHEPSTONE PROCEED ALONG RYDER STREET TURN LEFT INTO DENIS SHEPSTON STREET AND TURN RIGHT INTO REYNOLDS STREET, TURN LEFT INTO CONNOR STREET TURN RIGHT INTO AIKEN STREET, TURN LEFT INTO R102 PROCEED AND TURN RIGHT INTO N2 PROCEED AND TURN LEFT INTO R603, PROCEED AND TURN RIGHT INTO N3, PROCEED PASS MONTROSE GARAGE, PROCEED PASS VOSLOORUS, PROCEED INTO HARROW ROAD, ANDERSON STREET TO WANDERERS STREET INTO TAXI RANK IN JOHANNESBURG.

FROM APPROVED TAXI RANK IN WANDERERS STREET TAXI RANK IN JOHANNESBURG PROCEED TO N3. PROCEED TO PIETERMARITZBURG ALONG N3 AND TURN RIGHT INTO R603 TO UMBUMBULU TURN RIGHT INTO N2, PROCCED ALONG AND TURN LEFT INTO R102 PASS HIBBERDENE, PROCEED TURN RIGHT INTO AIKEN STREET TURN LEFT INTO CONNOR STREET RIGHT INTO REYNOLDS STREET LEFT INTO DENIS SHEPSTONE STREET RIGHT INTO RYDER STREET PROCEED TO APPROVED TAXI RANK IN PORT SHEPSTONE AND OFF-LOAD.

12.5 KZPRERC2808153 - PORT SHEPSTONE TO UMZINTO

ORWARD ROUTE:

FROM APPROVED TAXI BANK IN PORT SHEPSTONE PROCEED ALONG RYDER STREET TURN LEFT INTO DENIS SHEPSTONE STREET, PROCEED AND TURN RIGHT INTO WOOLY STREET AND TURN LEFT INTO CONNOR STREET AND TURN RIGHT INTO AIKEN STREET, PROCEED TURN LEFT INTO R102, PROCEED AND TURN RIGHT INTO N2 NORTH PROCEED AND TURN LEFT ISEZELA ROAD, PROCEED ALONG, PASS EMALANGENI, PROCEED STRAIGHT TURN RIGHT INTO APPROVED TAXI RANK AT UMZINTO. RETURN:

FROM APPROVED TAXI RANK INTO UMZINTO TURN LEFT INTO UMZINTO MAIN ROAD, PROCEED ALONG INTO SEZELA ROAD, TURN RIGHT INTO N2 SOUTH PROCEED AND PASS EFAFA, MTHWALUME, HIBBERDENE, PROCEED ALONG R102 TURN RIGHT INTO AIKEN STREET AND TURN LEFT INTO CONNOR STREET AND TURN RIGHT INTO WOOLY STREET AND LEFT INTO DENIS SHEPSTONE STREET TURN RIGHT INTO RYDER STREET STRAIGHT INTO APPROVED TAXI RANK IN PORT SHEPSTONE AND OFF-LOAD.

12.6 KZPRERC2808202 - PORT SHEPSTONE TO LUSIKISIKI (NEW)

FROM APPROVED TAXI RANK PORT SHEPSTONE ALONG RYDER STREET TURN RIGHT INTO NELSON MANDELA DRIVE, PROCEED TURN LEFT INTO QUALITY STREET, PROCEED TURN RIGHT INTO OSCAR NERO STREET AND TURN LEFT N2, PROCEED ALONG R61 NO PICK UP ON THE ROAD, PASS AT BHUKUZINI PROCEED AND APSS AT NHLEZI, FLAGSTAFF, PLANGWENI, NKONZO, MAGWAMBU, PHAMATHOU, THANDATHO, SAINT ELIZABETH HOSPITAL PROCEED, TURN LEFT INTO APPROVED TAXI RANK LUSIKISIKI.

HE LUNN:
FROM APPROVED TAXI RANK LUSIKISIKI TURN LEFT INTO R61 NO PICK UP ON THE ROAD, PROCEED ALONG R61 NO PICK UP AT FLAGSTAFF, BIZANA,
PROCEED AND PASS AT REBOUDT, LUKHOLO, PELEPELE, SEAVIEW, PORT EDWARD, TONGASI, SOUTH BROOM TURN RIGHT INTO ALFODAVE TURN
LEFT INTO R620, PASS MARGATE, PASS SHELLY BEACH TURN LEFT INTO R103 IZOTSHA ROAD TURN RIGHT INTO R61 PROCEED AND TURN LEFT INTO
N2, PROCEED, TURN RIGHT INTO OSCAR NERO STREET TURN LEFT INTO QUALITY STREET, TURN RIGHT INTO NELSON MANDELA DRIVE, PROCEED
AND TURN LEFT INTO RYDER STREET INTO APPROVED TAXI RANK PORT SHEPSTONE AND OFF-LOAD. CONDITION: THERE IS NO PICK UP IN MARGATE ON ROUTE FROM LUSIKISIKI.



LGKZNG43-2023-JAN

**REGION: ALL** 

KZPRERC2808251 - PORT SHEPSTONE TO BIZANA (NEW) FORWARD: 12.7

FORMAND:
FROM APPROVED TAXI RANK PORT SHEPSTONE INTO RYDER STREET TURN RIGHT INTO NELSON MANDELA DRIVE, PROCEED TURN LEFT INTO
QUALITY STREET AND RIGHT INTO NELSON MANDELA DRIVE, PROCEED TURN LEFT INTO QUALITY STREET AND RIGHT INTO OSCAR NERO STREET,
TURN LEFT INTO N2, PROCEED AND TURN RIGHT INTO R61 NO PICK UP OF PASSENGERS ON THE ROUTE, PROCEED ALONG R61 PASS SEA VIEW,
REDOUBT, PELEPELE, PROCEED ALONG R61 AND LEFT INTO APPROVED TAXI RANK IN BIZANA AND OFF-LOAD.

REDURD:
RETURN:
RETURN:
FROM APPROVED TAXI RANK BIZANA INTO R61 PROCEED ALONG R61 NO PICKING UP PASSENGERS BEFORE REACHING PORT SHEPSTONE TAXI
RANK LEFT INTO N2 PROCEED TURN RIGHT INTO OSCAR NERO STREET AND TURN LEFT INTO QUALITY STREET, PROCEED TURN RIGHT INTO
NELSON MANDELA DRIVE AND TURN LEFT INTO RYDER STREET AND INTO APPROVED TAXI RANK PORT SHEPSTONE AND OFF-LOAD.

12.8 KZPRERC2808349 - PORT SHEPSTONE TO UMZIMKHULU (NEW) FORWARD:

FORMARD.

FROM APPROVED TAXI RANK PORT SHEPSTONE INTO RYDER STREET TURN RIGHT INTO NELSON MANDELA DRIVE, PROCEED TURN RIGHT INTO N2
AND PROCEED ALONG, NO PICKING UP PASSENGERS, TURN RIGHT INTO R56, PROCEED AND PASS AT MBIZWENI HOSPITAL, PASS AT RIETVLEI
PROCEED TO APPROVED TAXI RANK UMZIMKHULU AND OFF-LOAD PASSENGERS.

HE LUHN:
FROM APPROVED TAXI RANK UMZIMKHULU TURN INTO R56 PROCEED ALONG R56 TURN LEFT INTO N2, PROCEED PASS HARDING, PROCEED PASS
IZINGOLWENI, MURCHISON, BHOBHOYI, MARBURG, PROCEED AND TURN LEFT INTO NELSON MANDELA DRIVE TURN LEFT INTO RYDER STREET AND
INTO APPROVED TAXI RANK PORT SHEPSTONE NO PICKING UP OF PASSENGERS ON THE ROUTE TO PORT SHEPSTONE.

KZPRERC2808398 - PORT SHEPSTONE TO KOSTAD (NEW) 12.9

FORWARD:
FROM APPROVED TAXI RANK PORT SHEPSTONE INTO RYDER STREET TURN RIGHT INTO NELSON MANDELA DRIVE PROCEED, TURN RIGHT N2 NO PICK UP ON N2, PROCEED AND TURN INTO R56 PROCEED AND JOIN KOKSTAD MAIN ROAD RIGHT INTO HOPE STREET, PROCEED TURN RIGHT INTO APPROVED TAXI RANK KOKSTAD AND OFF-LOAD PASSENGERS.

PROM APPROVED TAXI RANK KOKSTAD LEFT INTO HOPE STREET LEFT INTO MAIN ROAD JOIN R56 NO PICK UP ON THE ROAD TURN LEFT INTO N2, PROCEED PASS MURCHISON, BHOBHOYI, MARBURG TURN LEFT INTO NELSON MANDELA DRIVE, TURN LEFT INTO RYDER STREET AND INTO APPROVED TAXI RANK PORT SHEPSTONE AND OFF-LOAD PASSENGERS.



LGKZNG43-2023-JAN

**REGION: ALL** 

Application Number: APP0149228

Applicant: AS CIBANE 3) ID NO. 6603030602085

Association: ISIPINGO-DURBAN TAXI ASSOCIATION

Existing Licence Holder: NOT APPLICABLE 5)

**ID NO. NOT APPLICABLE** 

Type of application: NEW OPERATING LICENCE 7)

Vehicle Type: MINIBUS 9) Region: NINGIZMU 1 11)

2) Gazette Number: LGKZNG43-2023-JAN

4) **Applicant Address:** AVONDALE

**Existing Licence Holder Address:** NOT APPLICABLE 6)

8) Operating Licence Number: LGKZN1103000617

1 X 15 (SEATED) + 0 (STANDING) 10)

12.1

2209WC21004R00049472 - ISIPINGO TO DURBAN
FROM ISIPINGO TAXI RANK ON ALEXANDER AVENUE, TURN RIGHT INTO ALEXANDER AVENUE TURN LEFT INTO THOMAS LANE. RIGHT INTO CHURCH
LANE, LEFT INTO OLD MAIN ROAD, RIGHT INTO PROSPECTION ROAD (R102). LEFT INTO M2, LEFT INTO M3, LEFT INTO M00RE ROAD, RIGHT INTO
SYDNEY ROAD, INTO WARWICK AVENUE, RIGHT WEST STREET, TO THEATRE LANE TAXI RANK (2) OR PROCEED ALONG WEST STREET, LEFT INTO
FIELD STREET, RIGHT INTO COMMERCIAL ROAD. LEFT INTO ALIWAL STREET, LEFT INTO ORDINANCE ROAD, STRAIGHT INTO LEOPOLD STREET,
PROCEED TO MARKET ROAD: RANK 49 OFFLOAD.1.1. RETURN ROUTEDURBAN TO ISIPINGO FROM RANK 49 ON MARKET ROAD PROCEED ON
MARKET ROAD, PROCEED TO JOIN M4, LEFT N2, RIGHT INTO PROSPECTON ROAD (R102), LEFT INTO OLD MAIN ROAD, RIGHT INTO ALEXANDRA AVENUE, LEFT INTO ISIPINGO TAXI RANK.1.2.

ALTERNATE: FROM ISIPINGO TAXI RANK, ALEXANDRA AVENUE PROCEED AS PER ROUTE ONE TO TAXI RANK ON PROSPECTON ROAD OUTSIDE TOYOTA MAIN GATE, PROCEED ON PROSPECTON ROAD, LEFT INTO JOYNER ROAD, LEFT INTO THE EAST AVENUE ROAD. RIGHT INTO REFINERY DRIVE, RIGHT INTO THE EAST AVENUE, RIGHT INTO DRIVE, TURN AROUND AT SAPREF REFINERY GATES, AND PROCEED ON REFINERY DRIVE, RIGHT INTO THE EAST AVENUE, RIGHT INTO PROSPECTON ROAD, RIGHT INTO N2- AND PROCEED TO RANK 49 AS PER ROUTE 1 AND RETURN ALONG THE SAME ROUTE TO ISIPINGO TAXI

RETURN ROUTE DURBAN TO ISIPINGO: FROM TAXI RANK ON THEATRE LANE, LEFT INTO WEST STREET, LEFT INTO FIELD STREET, LEFT INTO LEOPOLD STREET, LEFT INTO MARKET ROAD, JOIN M4, AND PROCEED AS PER 1.1 TO ISIPINGO TAXI RANK.



LGKZNG43-2023-JAN

**REGION: ALL** 

Application Number: APP0149230 1)

3) Applicant: MR KHOWA ID NO. 7311175583081

Association: ZAMOKUHLE TAXI ASSSOCIATION (PORT SHEPS)

Existing Licence Holder: NOT APPLICABLE 5)

**ID NO.** NOT APPLICABLE

Type of application: NEW OPERATING LICENCE 7)

Vehicle Type: MINIBUS 9) Region: UGU-OGWINI

11)

Gazette Number: LGKZNG43-2023-JAN 2)

4) Applicant Address: O BOX 30 **PADDOCK** 

**Existing Licence Holder Address:** 6)

NOT APPLICABLE

8) **Operating Licence Number: NOTAVAILABLE** 

1 X 15 (SEATED) + 0 (STANDING) 10)

12.1 KZPRERC2808006 - PORT SHEPSTONE TO DURBAN

REPHENCESOGOUD FRONT ONE OF STATE TO SOLUTION OF STATE OF INTO REYNOLDS STREET PROCCED AND TURN LEFT INTO CONNER STREET, PROCEED AND TURN RIGHT INTO AIKEN STREET JOIN R102 NORTH, PROCEED ALONG R102 AFTER MHLUNGWA BRIDGE TURN RIGHT TO JOIN N2, PROCEED ALONG AND PASS SCOTTBURGH, PASS UMKOMAAS, PASS AMANZIMTOTI AND TURN LEFT INTO M4, PROCEED ALONG N2 AND TURN LEFT INTO M4 OR TURN LEFT INTO JOINER ROAD, PROCEED AND OFF-LOAD AT ISIPINGO, REUNION, MEGA CITY, WEMA AND PROCEED ALONG ANF TURN RIGHT INTO HIMALAYA ROAD AND TURN LEFT JOIN M4 PROCEED ALONG ANF TURN RIGHT INTO HIMALAYA ROAD AND TURN LEFT JOIN M4 PROCEED ALONG ANF TURN RIGHT INTO HIMALAYA ROAD AND TURN LEFT JOIN M4 PROCEED ALONG ANF TURN RIGHT INTO HIMALAYA ROAD AND TURN LEFT JOIN M4 PROCEED TO RANK 614 ON BROOK STREET OFF-LOAD PASSENGERS. RETURN ROUTE

RETURN ROUTE:
FROM APPROVED TAXI RANK 61A BROOK STREET PROCEED AND JOIN WEST STREET (DR PIXLEY KASEME) AND PROCEED TURN RIGHT INTO BROAD
STREET AND TURN RIGHT INTO SMITH STREET (ANTON LEMBEDE) PROCEED TURN LEFT TO M4 SOUTH PROCEED AND JOIN N2 SOUTH, PROCEED
ALONG N2 PASS UMTHWALUME, PROCEED TURN LEFT INTO R102, PROCEED PASS HIBBERDENE PROCEED ALONG R102 TURN RIGHT INTO AIKEN
STREET LEFT INTO CONNOR STREET AND TURN RIGHT INTO REYNOLD STREET TURN LEFT INTO DENIS SHEPSTONE TURN RIGHT INTO RYDER
STREET, PROCEED TO APPROVED TAXI RANK PORT SHEPSTONE. NO PICK-UPS ON THE ROAD BEFORE DESTINATION.

12.2 KZPRERC2808055 - PORT SHEPSTONE TO UMTATA

FROM PORT SHEPSTONE TAXI RANK TURN RIGHT INTO MANDELA DRIVE, PROCEED AND TURN RIGHT INTO N2, PROCEED ALONG PASS IZINGOLWENI, HARDING, LEFT INTO N2 PASS KOKSTAD, PASS MT AYLIFF, QUMBU, TSOLO, MT FRERE PROCEED TO UMTATA INTO MADEIRA STREET RIGHT INTO UMTATA TAXI RANK.

RELOWN.

FROM APPROVED TAXI RANK IN UMTATA TURN LEFT INTO MADEIRA STREET TURN RIGHT INTO N2 PROCEED ALONG N2 PASS MOUNT FRERE,
TSOLO, QUMBU, MT AYLIFF, KOKSTAD, HARDING, IZINGOLWENI, MURCHISTON, BOBOYI AND PROCEED, TURN LETT INTO MANDELA DRIVE, PROCEED
AND TURN LEFT INTO RYDER STREET INTO APPROVED TAXI RANK IN PORT SHEPSTONE AND OFF-LOAD.

12.3 KZPRERC2808104 - PORT SHEPSTONE TO JOHANNESBURG

FROM APPROVED TAXI RANK IN PORT SHEPSTONE PROCEED ALONG RYDER STREET TURN LEFT INTO DENIS SHEPSTON STREET AND TURN RIGHT INTO REYNOLDS STREET, TURN LEFT INTO CONNOR STREET TURN RIGHT INTO AIKEN STREET, TURN LEFT INTO R102 PROCEED AND TURN RIGHT INTO N2 PROCEED AND TURN LEFT INTO R603, PROCEED AND TURN RIGHT INTO N3, PROCEED PASS MONTROSE GARAGE, PROCEED PASS VOSLOORUS, PROCEED INTO HARROW ROAD, ANDERSON STREET TO WANDERERS STREET INTO TAXI RANK IN JOHANNESBURG.

RETURN: FROM APPROVED TAXI RANK IN WANDERERS STREET TAXI RANK IN JOHANNESBURG PROCEED TO N3, PROCEED TO PIETERMARITZBURG ALONG N3 AND TURN RIGHT INTO R603 TO UMBUMBULU TURN RIGHT INTO N2, PROCCED ALONG AND TURN LEFT INTO R102 PASS HIBBERDENE, PROCEED TURN RIGHT INTO AIKEN STREET TURN LEFT INTO CONNOR STREET RIGHT INTO REYNOLDS STREET LEFT INTO DENIS SHEPSTONE STREET RIGHT INTO RYDER STREET PROCEED TO APPROVED TAXI RANK IN PORT SHEPSTONE AND OFF-LOAD.

KZPRERC2808153 - PORT SHEPSTONE TO UMZINTO FORWARD ROUTE: 12.4

FORM APPROVED TAXI RANK IN PORT SHEPSTONE PROCEED ALONG RYDER STREET TURN LEFT INTO DENIS SHEPSTONE STREET, PROCEED AND TURN RIGHT INTO WOOLY STREET AND TURN LEFT INTO CONNOR STREET AND TURN RIGHT INTO AIKEN STREET, PROCEED TURN LEFT INTO R102, PROCEED AND TURN RIGHT INTO N2 NORTH PROCEED AND TURN LEFT ISEZELA ROAD, PROCEED ALONG, PASS EMALANGENI, PROCEED STRAIGHT TURN RIGHT INTO APPROVED TAXI RANK AT UMZINTO.

RETURN:
FROM APPROVED TAXI RANK INTO UMZINTO TURN LEFT INTO UMZINTO MAIN ROAD, PROCEED ALONG INTO SEZELA ROAD, TURN RIGHT INTO N2
SOUTH PROCEED AND PASS EFAFA, MTHWALUME, HIBBERDENE, PROCEED ALONG R102 TURN RIGHT INTO AIKEN STREET AND TURN LEFT INTO
CONNOR STREET AND TURN RIGHT INTO WOOLY STREET AND LEFT INTO DENIS SHEPSTONE STREET TURN RIGHT INTO RYDER STREET STRAIGHT
INTO APPROVED TAXI RANK IN PORT SHEPSTONE AND OFF-LOAD.

12.5 KZPRERC2808251 - PORT SHEPSTONE TO BIZANA (NEW)

FORWARD: FROM APPROVED TAXI RANK PORT SHEPSTONE INTO RYDER STREET TURN RIGHT INTO NELSON MANDELA DRIVE, PROCEED TURN LEFT INTO QUALITY STREET AND RIGHT INTO NELSON MANDELA DRIVE, PROCEED TURN LEFT INTO QUALITY STREET AND RIGHT INTO OSCAR NERO STREET, TURN LEFT INTO N2, PROCEED AND TURN RIGHT INTO R61 NO PICK UP OF PASSENGERS ON THE ROUTE, PROCEED ALONG R61 PASS SEA VIEW, REDOUBT, PELEPELE, PROCEED ALONG R61 AND LEFT INTO APPROVED TAXI RANK IN BIZANA AND OFF-LOAD.

RETORN.
FROM APPROVED TAXI RANK BIZANA INTO R61 PROCEED ALONG R61 NO PICKING UP PASSENGERS BEFORE REACHING PORT SHEPSTONE TAXI
RANK LEFT INTO N2 PROCEED TURN RIGHT INTO OSCAR NERO STREET AND TURN LEFT INTO QUALITY STREET, PROCEED TURN RIGHT INTO
NELSON MANDELA DRIVE AND TURN LEFT INTO RYDER STREET AND INTO APPROVED TAXI RANK PORT SHEPSTONE AND OFF-LOAD.

KZPRERC2808300 - PORT SHEPSTONE TO PIETERMARITZBURG (NEW)

FORWARD:

FORWARD.
FROM APPROVED TAXI RANK PORT SHEPSTONE PROCEED ALONG RYDER STREET TURN LEFT INTO DENIS SHEPSTONE STREET, PROCEED TURN RIGHT WOOLY STREET, PROCEED AND TURN RIGHT INTO AIKEN STREET, PROCEED TURN LEFT INTO R102, PROCEED TURN RIGHT INTO N2, PROCEED AND TURN LEFT INTO R603, PROCEED AND TURN RIGHT INTO N3, NO PICK UP ON ROUTE TO PIETERMARITZBURG, TAKE OFF RAMP AT BHAMBATHA ROAD (OLD GREYTOWN ROAD) TURN LEFT CHURCH STREET, LEFT INTO OLD MARKET TAXI RANK, DROP PASSÉNGERS.

RETURN:
FROM CHURCH STREET NO.3 INTO OLD MARKET STREET TURN INTO HENRIETTA STREET, TURN RIGHT INTO JABU NDLOVU STREET TURN LEFT INTO
CHIEF ALBERT LUTHULI STREET INTO ALLEN PATON STREET, PROCEED TO N3 TURN LEFT TO UMLAAZ ROAD AND RIGHT TO R603 AND PROCEED
WINKELSPRUIT TURN LEFT INTO N2 ON RAMP PROCEED ON N2 PASS SEZELA, IFAFA, UMTHWALUME, TURN LEFT INTO R102 PASS AT HIBBERDENE,
PASS MELVILLE, UMTENTWENI AND TURN RIGHT INTO AIKEN STREET AND TURN LEFT INTO CONNOR STREET AND TURN RIGHT INTO REYNOLDS
STREET AND TURN LEFT INTO DENIS SHEPSTONE STREET TURN RIGHT INTO RYDER STREET PROCEED TO APPROVED TAXI RANK IN PORT
SHEPSTONE AND DROP OFF NO PICKING UP OF PASSENGERS ON THE WAY UNTIL REACHING APPROVED TAXI RANK IN PORT SHEPSTONE.



LGKZNG43-2023-JAN

**REGION: ALL** 

12.7 KZPRERC2808349 - PORT SHEPSTONE TO UMZIMKHULU (NEW)

FROM APPROVED TAXI RANK PORT SHEPSTONE INTO RYDER STREET TURN RIGHT INTO NELSON MANDELA DRIVE, PROCEED TURN RIGHT INTO N2 AND PROCEED ALONG, NO PICKING UP PASSENGERS, TURN RIGHT INTO R56, PROCEED AND PASS AT MBIZWENI HOSPITAL, PASS AT RIETVLEI PROCEED TO APPROVED TAXI RANK UMZIMKHULU AND OFF-LOAD PASSENGERS.

FROM APPROVED TAXI RANK UMZIMKHULU TURN INTO R56 PROCEED ALONG R56 TURN LEFT INTO N2, PROCEED PASS HARDING, PROCEED PASS IZINGOLWENI, MURCHISON, BHOBHOYI, MARBURG, PROCEED AND TURN LEFT INTO NELSON MANDELA DRIVE TURN LEFT INTO RYDER STREET AND INTO APPROVED TAXI RANK PORT SHEPSTONE NO PICKING UP OF PASSENGERS ON THE ROUTE TO PORT SHEPSTONE.

KZPRERC2808398 - PORT SHEPSTONE TO KOSTAD (NEW) FORWARD:

FROM APPROVED TAXI RANK PORT SHEPSTONE INTO RYDER STREET TURN RIGHT INTO NELSON MANDELA DRIVE PROCEED, TURN RIGHT N2 NO PICK UP ON N2, PROCEED AND TURN INTO R56 PROCEED AND JOIN KOKSTAD MAIN ROAD RIGHT INTO HOPE STREET, PROCEED TURN RIGHT INTO APPROVED TAXI RANK KOKSTAD AND OFF-LOAD PASSENGERS.

NETOWN.

RECOMN.

REC



LGKZNG43-2023-JAN

**REGION: ALL** 

Application Number: APP0149232 1)

3) Applicant: MR KHOWA ID NO. 7311175583081

Association: ZAMOKUHLE TAXI ASSSOCIATION (PORT SHEPS)

Existing Licence Holder: NOT APPLICABLE 5)

**ID NO.** NOT APPLICABLE

**Existing Licence Holder Address:** 6)

NOT APPLICABLE

O BOX 30

**PADDOCK** 

Applicant Address:

Type of application: NEW OPERATING LICENCE 7)

Vehicle Type: MINIBUS 9) Region: UGU-OGWINI 11)

8) **Operating Licence Number: NOTAVAILABLE** 

Gazette Number: LGKZNG43-2023-JAN

1 X 15 (SEATED) + 0 (STANDING) 10)

12.1 KZPRERC2808006 - PORT SHEPSTONE TO DURBAN

REPHENCESOGOUD FRONT ONE OF STATE TO SOLUTION OF STATE OF INTO REYNOLDS STREET PROCCED AND TURN LEFT INTO CONNER STREET, PROCEED AND TURN RIGHT INTO AIKEN STREET JOIN R102 NORTH, PROCEED ALONG R102 AFTER MHLUNGWA BRIDGE TURN RIGHT TO JOIN N2, PROCEED ALONG AND PASS SCOTTBURGH, PASS UMKOMAAS, PASS AMANZIMTOTI AND TURN LEFT INTO M4, PROCEED ALONG N2 AND TURN LEFT INTO M4 OR TURN LEFT INTO JOINER ROAD, PROCEED AND OFF-LOAD AT ISIPINGO, REUNION, MEGA CITY, WEMA AND PROCEED ALONG ANF TURN RIGHT INTO HIMALAYA ROAD AND TURN LEFT JOIN M4 PROCEED ALONG ANF TURN RIGHT INTO HIMALAYA ROAD AND TURN LEFT JOIN M4 PROCEED ALONG ANF TURN RIGHT INTO HIMALAYA ROAD AND TURN LEFT JOIN M4 PROCEED ALONG ANF TURN RIGHT INTO HIMALAYA ROAD AND TURN LEFT JOIN M4 PROCEED TO RANK 614 ON BROOK STREET OFF-LOAD PASSENGERS. RETURN ROUTE

2)

4)

RETURN ROUTE:
FROM APPROVED TAXI RANK 61A BROOK STREET PROCEED AND JOIN WEST STREET (DR PIXLEY KASEME) AND PROCEED TURN RIGHT INTO BROAD
STREET AND TURN RIGHT INTO SMITH STREET (ANTON LEMBEDE) PROCEED TURN LEFT TO M4 SOUTH PROCEED AND JOIN N2 SOUTH, PROCEED
ALONG N2 PASS UMTHWALUME, PROCEED TURN LEFT INTO R102, PROCEED PASS HIBBERDENE PROCEED ALONG R102 TURN RIGHT INTO AIKEN
STREET LEFT INTO CONNOR STREET AND TURN RIGHT INTO REYNOLD STREET TURN LEFT INTO DENIS SHEPSTONE TURN RIGHT INTO RYDER
STREET, PROCEED TO APPROVED TAXI RANK PORT SHEPSTONE. NO PICK-UPS ON THE ROAD BEFORE DESTINATION.

12.2 KZPRERC2808055 - PORT SHEPSTONE TO LIMITATA

FORWARD ROUTE:
FROM PORT SHEPSTONE TO UNITATA
FORWARD ROUTE:
FROM PORT SHEPSTONE TAXI RANK TURN RIGHT INTO MANDELA DRIVE, PROCEED AND TURN RIGHT INTO N2, PROCEED ALONG PASS
IZINGOLWENI, HARDING, LEFT INTO N2 PASS KOKSTAD, PASS MT AYLIFF, QUMBU, TSOLO, MT FRERE PROCEED TO UMTATA INTO MADEIRA STREET
RIGHT INTO UMTATA TAXI RANK.

RELIGIN.
FROM APPROVED TAXI RANK IN UMTATA TURN LEFT INTO MADEIRA STREET TURN RIGHT INTO N2 PROCEED ALONG N2 PASS MOUNT FRERE,
TSOLO, QUMBU, MT AYLIFF, KOKSTAD, HARDING, IZINGOLWENI, MURCHISTON, BOBOYI AND PROCEED, TURN LETT INTO MANDELA DRIVE, PROCEED
AND TURN LEFT INTO RYDER STREET INTO APPROVED TAXI RANK IN PORT SHEPSTONE AND OFF-LOAD.

12.3 KZPRERC2808104 - PORT SHEPSTONE TO JOHANNESBURG

FORWARD ROUTE

FROM APPROVED TAXI RANK IN PORT SHEPSTONE PROCEED ALONG RYDER STREET TURN LEFT INTO DENIS SHEPSTON STREET AND TURN RIGHT INTO REYNOLDS STREET, TURN LEFT INTO CONNOR STREET TURN RIGHT INTO AIKEN STREET, TURN LEFT INTO R102 PROCEED AND TURN RIGHT INTO N2 PROCEED AND TURN LEFT INTO R603, PROCEED AND TURN RIGHT INTO N3, PROCEED PASS MONTROSE GARAGE, PROCEED PASS VOSLOORUS, PROCEED INTO HARROW ROAD, ANDERSON STREET TO WANDERERS STREET INTO TAXI RANK IN JOHANNESBURG.

RETURN: FROM APPROVED TAXI RANK IN WANDERERS STREET TAXI RANK IN JOHANNESBURG PROCEED TO N3, PROCEED TO PIETERMARITZBURG ALONG N3 AND TURN RIGHT INTO R603 TO UMBUMBULU TURN RIGHT INTO N2, PROCCED ALONG AND TURN LEFT INTO R102 PASS HIBBERDENE, PROCEED TURN RIGHT INTO AIKEN STREET TURN LEFT INTO CONNOR STREET RIGHT INTO REYNOLDS STREET LEFT INTO DENIS SHEPSTONE STREET RIGHT INTO RYDER STREET PROCEED TO APPROVED TAXI RANK IN PORT SHEPSTONE AND OFF-LOAD.

KZPRERC2808153 - PORT SHEPSTONE TO UMZINTO FORWARD ROUTE: 12.4

FORM APPROVED TAXI RANK IN PORT SHEPSTONE PROCEED ALONG RYDER STREET TURN LEFT INTO DENIS SHEPSTONE STREET, PROCEED AND TURN RIGHT INTO WOOLY STREET AND TURN LEFT INTO CONNOR STREET AND TURN RIGHT INTO AIKEN STREET, PROCEED TURN LEFT INTO R102, PROCEED AND TURN RIGHT INTO N2 NORTH PROCEED AND TURN LEFT ISEZELA ROAD, PROCEED ALONG, PASS EMALANGENI, PROCEED STRAIGHT TURN RIGHT INTO APPROVED TAXI RANK AT UMZINTO.

RETURN:
FROM APPROVED TAXI RANK INTO UMZINTO TURN LEFT INTO UMZINTO MAIN ROAD, PROCEED ALONG INTO SEZELA ROAD, TURN RIGHT INTO N2
SOUTH PROCEED AND PASS EFAFA, MTHWALUME, HIBBERDENE, PROCEED ALONG R102 TURN RIGHT INTO AIKEN STREET AND TURN LEFT INTO
CONNOR STREET AND TURN RIGHT INTO WOOLY STREET AND LEFT INTO DENIS SHEPSTONE STREET TURN RIGHT INTO RYDER STREET STRAIGHT
INTO APPROVED TAXI RANK IN PORT SHEPSTONE AND OFF-LOAD.

12.5 KZPRERC2808251 - PORT SHEPSTONE TO BIZANA (NEW)

FORWARD: FROM APPROVED TAXI RANK PORT SHEPSTONE INTO RYDER STREET TURN RIGHT INTO NELSON MANDELA DRIVE, PROCEED TURN LEFT INTO QUALITY STREET AND RIGHT INTO NELSON MANDELA DRIVE, PROCEED TURN LEFT INTO QUALITY STREET AND RIGHT INTO OSCAR NERO STREET, TURN LEFT INTO N2, PROCEED AND TURN RIGHT INTO R61 NO PICK UP OF PASSENGERS ON THE ROUTE, PROCEED ALONG R61 PASS SEA VIEW, REDOUBT, PELEPELE, PROCEED ALONG R61 AND LEFT INTO APPROVED TAXI RANK IN BIZANA AND OFF-LOAD.

RETORN.
FROM APPROVED TAXI RANK BIZANA INTO R61 PROCEED ALONG R61 NO PICKING UP PASSENGERS BEFORE REACHING PORT SHEPSTONE TAXI
RANK LEFT INTO N2 PROCEED TURN RIGHT INTO OSCAR NERO STREET AND TURN LEFT INTO QUALITY STREET, PROCEED TURN RIGHT INTO
NELSON MANDELA DRIVE AND TURN LEFT INTO RYDER STREET AND INTO APPROVED TAXI RANK PORT SHEPSTONE AND OFF-LOAD.

KZPRERC2808300 - PORT SHEPSTONE TO PIETERMARITZBURG (NEW)

FORWARD:

FORWARD.
FROM APPROVED TAXI RANK PORT SHEPSTONE PROCEED ALONG RYDER STREET TURN LEFT INTO DENIS SHEPSTONE STREET, PROCEED TURN RIGHT WOOLY STREET, PROCEED AND TURN RIGHT INTO AIKEN STREET, PROCEED TURN LEFT INTO R102, PROCEED TURN RIGHT INTO N2, PROCEED AND TURN LEFT INTO R603, PROCEED AND TURN RIGHT INTO N3, NO PICK UP ON ROUTE TO PIETERMARITZBURG, TAKE OFF RAMP AT BHAMBATHA ROAD (OLD GREYTOWN ROAD) TURN LEFT CHURCH STREET, LEFT INTO OLD MARKET TAXI RANK, DROP PASSÉNGERS.

RETURN:
FROM CHURCH STREET NO.3 INTO OLD MARKET STREET TURN INTO HENRIETTA STREET, TURN RIGHT INTO JABU NDLOVU STREET TURN LEFT INTO
CHIEF ALBERT LUTHULI STREET INTO ALLEN PATON STREET, PROCEED TO N3 TURN LEFT TO UMLAAZ ROAD AND RIGHT TO R603 AND PROCEED
WINKELSPRUIT TURN LEFT INTO N2 ON RAMP PROCEED ON N2 PASS SEZELA, IFAFA, UMTHWALUME, TURN LEFT INTO R102 PASS AT HIBBERDENE,
PASS MELVILLE, UMTENTWENI AND TURN RIGHT INTO AIKEN STREET AND TURN LEFT INTO CONNOR STREET AND TURN RIGHT INTO REYNOLDS
STREET AND TURN LEFT INTO DENIS SHEPSTONE STREET TURN RIGHT INTO RYDER STREET PROCEED TO APPROVED TAXI RANK IN PORT
SHEPSTONE AND DROP OFF NO PICKING UP OF PASSENGERS ON THE WAY UNTIL REACHING APPROVED TAXI RANK IN PORT SHEPSTONE.



LGKZNG43-2023-JAN

**REGION: ALL** 

12.7 KZPRERC2808349 - PORT SHEPSTONE TO UMZIMKHULU (NEW)

FROM APPROVED TAXI RANK PORT SHEPSTONE INTO RYDER STREET TURN RIGHT INTO NELSON MANDELA DRIVE, PROCEED TURN RIGHT INTO N2 AND PROCEED ALONG, NO PICKING UP PASSENGERS, TURN RIGHT INTO R56, PROCEED AND PASS AT MBIZWENI HOSPITAL, PASS AT RIETVLEI PROCEED TO APPROVED TAXI RANK UMZIMKHULU AND OFF-LOAD PASSENGERS.

FROM APPROVED TAXI RANK UMZIMKHULU TURN INTO R56 PROCEED ALONG R56 TURN LEFT INTO N2, PROCEED PASS HARDING, PROCEED PASS IZINGOLWENI, MURCHISON, BHOBHOYI, MARBURG, PROCEED AND TURN LEFT INTO NELSON MANDELA DRIVE TURN LEFT INTO RYDER STREET AND INTO APPROVED TAXI RANK PORT SHEPSTONE NO PICKING UP OF PASSENGERS ON THE ROUTE TO PORT SHEPSTONE.

KZPRERC2808398 - PORT SHEPSTONE TO KOSTAD (NEW) FORWARD:

FROM APPROVED TAXI RANK PORT SHEPSTONE INTO RYDER STREET TURN RIGHT INTO NELSON MANDELA DRIVE PROCEED, TURN RIGHT N2 NO PICK UP ON N2, PROCEED AND TURN INTO R56 PROCEED AND JOIN KOKSTAD MAIN ROAD RIGHT INTO HOPE STREET, PROCEED TURN RIGHT INTO APPROVED TAXI RANK KOKSTAD AND OFF-LOAD PASSENGERS.

NETOWN.

RECOMN.

REC



LGKZNG43-2023-JAN

**REGION: ALL** 

Application Number: APP0149234

Applicant: AS CIBANE 3) ID NO. 6603030602085

Association: ISIPINGO-DURBAN TAXI ASSOCIATION

**Existing Licence Holder:** NOT APPLICABLE **ID NO.** NOT APPLICABLE 5)

Type of application: NEW OPERATING LICENCE 7)

Vehicle Type: MINIBUS 9)

Region: NINGIZMU 1 11)

2) Gazette Number: LGKZNG43-2023-JAN

4) Applicant Address: 24 WAVE CREST ROAD ATHLONE PARK AMANZIMTOTI KWA-ZULU NATAL 4126

**Existing Licence Holder Address:** NOT APPLICABLE 6)

Operating Licence Number: LGKZN1103000618 8)

1 X 15 (SEATED) + 0 (STANDING) 10)

12.1

2209WC21004R00049472 - ISIPINGO TO DURBAN
FROM ISIPINGO TAXI RANK ON ALEXANDER AVENUE, TURN RIGHT INTO ALEXANDER AVENUE TURN LEFT INTO THOMAS LANE. RIGHT INTO CHURCH
LANE, LEFT INTO OLD MAIN ROAD, RIGHT INTO PROSPECTION ROAD (R102). LEFT INTO N2, LEFT INTO M4, LEFT INTO MOORE ROAD, RIGHT INTO
SYDNEY ROAD, INTO WARWICK AVENUE, RIGHT WEST STREET TO THEATRE LANE TAXI RANK (Z) OR PROCEED ALONG WEST STREET, LEFT INTO
FIELD STREET, RIGHT INTO COMMERCIAL ROAD. LEFT INTO ALIWAL STREET, LEFT INTO ORDINANCE ROAD, STRAIGHT INTO LEOPOLD STREET,
PROCEED TO MARKET ROAD: RANK 49- OFFLOAD.1.1. RETURN ROUTEDURBAN TO ISIPINGO FROM RANK 49 ON MARKET ROAD PROCEED ON
MARKET ROAD, PROCEED TO JOIN M4, LEFT N2, RIGHT INTO PROSPECTON ROAD (R102), LEFT INTO OLD MAIN ROAD, RIGHT INTO ALEXANDRA AVENUE, LEFT INTO ISIPINGO TAXI RANK.1.2.

ALTERNATE: FROM ISIPINGO TAXI RANK, ALEXANDRA AVENUE PROCEED AS PER ROUTE ONE TO TAXI RANK ON PROSPECTON ROAD OUTSIDE TOYOTA MAIN GATE, PROCEED ON PROSPECTON ROAD, LEFT INTO JOYNER ROAD, LEFT INTO THE EAST AVENUE ROAD. RIGHT INTO REFINERY DRIVE, TURN AROUND AT SAPREF REFINERY GATES, AND PROCEED ON REFINERY DRIVE. RIGHT INTO THE EAST AVENUE, RIGHT INTO PROSPECTON ROAD, RIGHT INTO N2- AND PROCEED TO RANK 49 AS PER ROUTE 1 AND RETURN ALONG THE SAME ROUTE TO ISIPINGO TAXI RANK1.3.

RETURN ROUTE DURBAN TO ISIPINGO: FROM TAXI RANK ON THEATRE LANE, LEFT INTO WEST STREET, LEFT INTO FIELD STREET, LEFT INTO LEOPOLD STREET, LEFT INTO MARKET ROAD, JOIN M4, AND PROCEED AS PER 1.1 TO ISIPINGO TAXI RANK.



LGKZNG43-2023-JAN

**REGION: ALL** 

Application Number: APP0149247

3) Applicant: AS CIBANE ID NO. 6603030602085

Association: ISIPINGO-DURBAN TAXI ASSOCIATION

Existing Licence Holder: NOT APPLICABLE 5) **ID NO. NOT APPLICABLE** 

Type of application: NEW OPERATING LICENCE 7)

Vehicle Type: MINIBUS 9)

Region: NINGIZMU 1

11)

Gazette Number: LGKZNG43-2023-JAN 2)

4) Applicant Address: 24 WAVECREST ROAD ATHLONE PARK AMANZIMTOTI KWA-ZULU NATAL 2146

**Existing Licence Holder Address:** 6) NOT APPLICABLE

Operating Licence Number: LGKZN1103000623 8)

1 X 15 (SEATED) + 0 (STANDING) 10)

12.1

2209WC21004R00049472 - ISIPINGO TO DURBAN
FROM ISIPINGO TAXI RANK ON ALEXANDER AVENUE, TURN RIGHT INTO ALEXANDER AVENUE TURN LEFT INTO THOMAS LANE. RIGHT INTO CHURCH
LANE, LEFT INTO OLD MAIN ROAD, RIGHT INTO PROSPECTION ROAD (R102). LEFT INTO N2, LEFT INTO M4, LEFT INTO M00RE ROAD, RIGHT INTO
SYDNEY ROAD, INTO WARWICK AVENUE, RIGHT WEST STREET TO THEATRE LANE TAXI RANK (Z) OR PROCEED ALONG WEST STREET, LEFT INTO
FIELD STREET, RIGHT INTO COMMERCIAL ROAD. LEFT INTO ALIWAL STREET, LEFT INTO ORDINANCE ROAD, STRAIGHT INTO LEOPOLD STREET, PROCEED TO MARKET ROAD: RANK 49- OFFLOAD.1.1. RETURN ROUTEDURBAN TO ISIPINGO FROM RANK 49 ON MARKET ROAD PROCEED ON MARKET ROAD, PROCEED TO JOIN M4, LEFT N2, RIGHT INTO PROSPECTON ROAD (R102), LEFT INTO OLD MAIN ROAD, RIGHT INTO ALEXANDRA AVENUE, LEFT INTO ISIPINGO TAXI RANK.1.2.

ALTERNATE: FROM ISIPINGO TAXI RANK, ALEXANDRA AVENUE PROCEED AS PER ROUTE ONE TO TAXI RANK ON PROSPECTON ROAD OUTSIDE TOYOTA MAIN GATE, PROCEED ON PROSPECTON ROAD, LEFT INTO JOYNER ROAD, LEFT INTO THE EAST AVENUE ROAD. RIGHT INTO REFINERY DRIVE, TURN AROUND AT SAPREF REFINERY GATES, AND PROCEED ON REFINERY DRIVE. RIGHT INTO THE EAST AVENUE, RIGHT INTO PROSPECTON ROAD, RIGHT INTO N2- AND PROCEED TO RANK 49 AS PER ROUTE 1 AND RETURN ALONG THE SAME ROUTE TO ISIPINGO TAXI RANK1.3.

RETURN ROUTE DURBAN TO ISIPINGO: FROM TAXI RANK ON THEATRE LANE, LEFT INTO WEST STREET, LEFT INTO FIELD STREET, LEFT INTO LEOPOLD STREET, LEFT INTO MARKET ROAD, JOIN M4, AND PROCEED AS PER 1.1 TO ISIPINGO TAXI RANK

12.2

21004R21004R00049471 - CONDITIONS
1.PASSENGERS MAY BE PICKED UP AND/OR SET DOWN ONLY AT DESIGNATED TAXI RANK OR TAXI STOP, WHICH SHALL EXCLUDE BUS STOPS.
2.ON THE IN BOUND TRIP TO DURBAN, NO PASSENGERS MAY BE PICKED UP EN ROUTE FROM ENTERING THE N2, UNTIL REACHING RANK 49 AND Z TAXI BANKS

I AM HANDS.
3.ON THE RETURN TRIP TO ISIPINGO, NO PASSENGERS MAY BE SET DOWN UNTIL REACING PROSPECTION OR ISIPINGO.
4.ENTRY OR RANKING ON PRIVATE PROPERTY IS NOT PERMITTED WITHOUT WRITTEN PERMISSION OF THE LANDLORD, A COPY OF WHICH MUST BE

4.ENTRY OR RANKING ON PRIVATE PHOPERLY IS NOT PERMITTED WITHOUT WITHOUT WITHOUT THE BOARD.

SUPPLIED TO THE BOARD.

S.WITHOUT HAVING ENTERED INTO AN AGREEMENT WITH OTHER OPERATORS ON A COMMON ROUTE, AS CONTEMPLATED BY SECTION 88(2)(B) OF ACT 22 OF 2000, THE PICKING UP OR SETTING DOWN OF PASSENGERS ON SUCH ROUTE IS NOT PERMITTED. A COPY OF SUCH AGREEMENT MUST BE SUPPLIED TO THE BOARD.

6.AT RANKS, WHETHER ON – STREET OR OFF – STREET, ONLY THE TAXIS THAT CAN BE ACCOMODATED IN THE DEMARCATED AREA MAY OCCUPY THE RANK, EXCESS VEHICLES MUST HOLD ELSEWHERE AT DESIGNATED HOLDING AREAS.

7.RANK PERMITS OR LETTERS OF AUTHORITY MUST BE PRODUCED IN RESPECT OF ALL RANKS IN MUNICIPAL AREAS, IN PARTICULAR MAJOR

TOWNS AND CITIES.

8. THE ALLOCATION OF ANY ROUTE OR PORTION OF A ROUTE IS SUBJECT TO THE CONDITION THAT IT HAS BEEN APPROVED AND ALLOCATED IN GOOD FAITH AND THAT SUCH ROUTE WILL BE INVALID SHOULD IT TRANSPIRE THAT THE ROUTE OR PORTION THEREOF WILL, OR HAS CAUSED CONFLICT DUE TO IT HAVING BEEN APPROVED BASED ON INCORRECT OR FALSE INFORMATION SUPPLIED TO THE BOARD OR AS A RESULT OF AN ERROR. IN SUCH INSTANCE THE OPERATING LICENCE MUST BE RETURNED TO THE BOARD FOR CORRECTION.

9.THE VEHICLE MUST BE COVERED BY MOTOR VEHICLE INSURANCE AS WELL AS PERSONAL LIABILITY INSURANCE



LGKZNG43-2023-JAN

**REGION: ALL** 

Application Number: APP0149249

Applicant: AS CIBANE 3) ID NO. 6603030602085

Association: ISIPINGO-DURBAN TAXI ASSOCIATION

**Existing Licence Holder:** NOT APPLICABLE **ID NO.** NOT APPLICABLE 5)

Type of application: NEW OPERATING LICENCE 7)

Vehicle Type: MINIBUS 9)

Region: NINGIZMU 1 11)

2) Gazette Number: LGKZNG43-2023-JAN

4) Applicant Address: 24 WAVECREST ROAD ATHLONE PARK AMANZIMTOTI KWA-ZULU NATAL 4126

**Existing Licence Holder Address:** NOT APPLICABLE 6)

Operating Licence Number: LGKZN1103000628 8)

1 X 15 (SEATED) + 0 (STANDING) 10)

12.1

2209WC21004R00049472 - ISIPINGO TO DURBAN
FROM ISIPINGO TAXI RANK ON ALEXANDER AVENUE, TURN RIGHT INTO ALEXANDER AVENUE TURN LEFT INTO THOMAS LANE. RIGHT INTO CHURCH
LANE, LEFT INTO OLD MAIN ROAD, RIGHT INTO PROSPECTION ROAD (R102). LEFT INTO N2, LEFT INTO M4, LEFT INTO MOORE ROAD, RIGHT INTO
SYDNEY ROAD, INTO WARWICK AVENUE, RIGHT WEST STREET TO THEATRE LANE TAXI RANK (Z) OR PROCEED ALONG WEST STREET, LEFT INTO
FIELD STREET, RIGHT INTO COMMERCIAL ROAD. LEFT INTO ALIWAL STREET, LEFT INTO ORDINANCE ROAD, STRAIGHT INTO LEOPOLD STREET,
PROCEED TO MARKET ROAD: RANK 49- OFFLOAD.1.1. RETURN ROUTEDURBAN TO ISIPINGO FROM RANK 49 ON MARKET ROAD PROCEED ON
MARKET ROAD, PROCEED TO JOIN M4, LEFT N2, RIGHT INTO PROSPECTON ROAD (R102), LEFT INTO OLD MAIN ROAD, RIGHT INTO ALEXANDRA AVENUE, LEFT INTO ISIPINGO TAXI RANK.1.2.

ALTERNATE: FROM ISIPINGO TAXI RANK, ALEXANDRA AVENUE PROCEED AS PER ROUTE ONE TO TAXI RANK ON PROSPECTON ROAD OUTSIDE TOYOTA MAIN GATE, PROCEED ON PROSPECTON ROAD, LEFT INTO JOYNER ROAD, LEFT INTO THE EAST AVENUE ROAD. RIGHT INTO REFINERY DRIVE, TURN AROUND AT SAPREF REFINERY GATES, AND PROCEED ON REFINERY DRIVE. RIGHT INTO THE EAST AVENUE, RIGHT INTO PROSPECTON ROAD, RIGHT INTO N2- AND PROCEED TO RANK 49 AS PER ROUTE 1 AND RETURN ALONG THE SAME ROUTE TO ISIPINGO TAXI RANK1.3.

RETURN ROUTE DURBAN TO ISIPINGO: FROM TAXI RANK ON THEATRE LANE, LEFT INTO WEST STREET, LEFT INTO FIELD STREET, LEFT INTO LEOPOLD STREET, LEFT INTO MARKET ROAD, JOIN M4, AND PROCEED AS PER 1.1 TO ISIPINGO TAXI RANK.



LGKZNG43-2023-JAN

**REGION: ALL** 

Application Number: APP0149255 1)

3) Applicant: AS CIBANE ID NO. 6603030602085

Association: ISIPINGO-DURBAN TAXI ASSOCIATION

**Existing Licence Holder:** NOT APPLICABLE **ID NO.** NOT APPLICABLE 5)

Type of application: NEW OPERATING LICENCE 7)

Vehicle Type: MINIBUS 9)

Region: NINGIZMU 1 11)

Gazette Number: LGKZNG43-2023-JAN 2)

4) Applicant Address: 24 WAVECREST ROAD ATHLONE PARK AMANZIMTOTI KWA-ZULU NATAL 4126

**Existing Licence Holder Address:** 6) NOT APPLICABLE

Operating Licence Number: LGKZN1103000635 8)

1 X 15 (SEATED) + 0 (STANDING) 10)

12.1

2209WC21004R00049472 - ISIPINGO TO DURBAN
FROM ISIPINGO TAXI RANK ON ALEXANDER AVENUE, TURN RIGHT INTO ALEXANDER AVENUE TURN LEFT INTO THOMAS LANE. RIGHT INTO CHURCH
LANE, LEFT INTO OLD MAIN ROAD, RIGHT INTO PROSPECTION ROAD (R102). LEFT INTO N2, LEFT INTO M4, LEFT INTO M00RE ROAD, RIGHT INTO
SYDNEY ROAD, INTO WARWICK AVENUE, RIGHT WEST STREET TO THEATRE LANE TAXI RANK (Z) OR PROCEED ALONG WEST STREET, LEFT INTO
FIELD STREET, RIGHT INTO COMMERCIAL ROAD. LEFT INTO ALIWAL STREET, LEFT INTO ORDINANCE ROAD, STRAIGHT INTO LEOPOLD STREET, PROCEED TO MARKET ROAD: RANK 49- OFFLOAD.1.1. RETURN ROUTEDURBAN TO ISIPINGO FROM RANK 49 ON MARKET ROAD PROCEED ON MARKET ROAD, PROCEED TO JOIN M4, LEFT N2, RIGHT INTO PROSPECTON ROAD (R102), LEFT INTO OLD MAIN ROAD, RIGHT INTO ALEXANDRA AVENUE, LEFT INTO ISIPINGO TAXI RANK.1.2.

ALTERNATE: FROM ISIPINGO TAXI RANK, ALEXANDRA AVENUE PROCEED AS PER ROUTE ONE TO TAXI RANK ON PROSPECTON ROAD OUTSIDE TOYOTA MAIN GATE, PROCEED ON PROSPECTON ROAD, LEFT INTO JOYNER ROAD, LEFT INTO THE EAST AVENUE ROAD. RIGHT INTO REFINERY DRIVE, TURN AROUND AT SAPREF REFINERY GATES, AND PROCEED ON REFINERY DRIVE. RIGHT INTO THE EAST AVENUE, RIGHT INTO PROSPECTON ROAD, RIGHT INTO N2- AND PROCEED TO RANK 49 AS PER ROUTE 1 AND RETURN ALONG THE SAME ROUTE TO ISIPINGO TAXI RANK1.3.

RETURN ROUTE DURBAN TO ISIPINGO: FROM TAXI RANK ON THEATRE LANE, LEFT INTO WEST STREET, LEFT INTO FIELD STREET, LEFT INTO LEOPOLD STREET, LEFT INTO MARKET ROAD, JOIN M4, AND PROCEED AS PER 1.1 TO ISIPINGO TAXI RANK

12.2

21004R21004R00049471 - CONDITIONS
1.PASSENGERS MAY BE PICKED UP AND/OR SET DOWN ONLY AT DESIGNATED TAXI RANK OR TAXI STOP, WHICH SHALL EXCLUDE BUS STOPS.
2.ON THE IN BOUND TRIP TO DURBAN, NO PASSENGERS MAY BE PICKED UP EN ROUTE FROM ENTERING THE N2, UNTIL REACHING RANK 49 AND Z TAXI BANKS

I AM HANDS.
3.ON THE RETURN TRIP TO ISIPINGO, NO PASSENGERS MAY BE SET DOWN UNTIL REACING PROSPECTION OR ISIPINGO.
4.ENTRY OR RANKING ON PRIVATE PROPERTY IS NOT PERMITTED WITHOUT WRITTEN PERMISSION OF THE LANDLORD, A COPY OF WHICH MUST BE

4.ENTRY OR RANKING ON PRIVATE PHOPERLY IS NOT PERMITTED WITHOUT WITHOUT WITHOUT SUPPLIED TO THE BOARD.

SUPPLIED TO THE BOARD.

S.WITHOUT HAVING ENTERED INTO AN AGREEMENT WITH OTHER OPERATORS ON A COMMON ROUTE, AS CONTEMPLATED BY SECTION 88(2)(B) OF ACT 22 OF 2000, THE PICKING UP OR SETTING DOWN OF PASSENGERS ON SUCH ROUTE IS NOT PERMITTED. A COPY OF SUCH AGREEMENT MUST BE SUPPLIED TO THE BOARD.

6.AT RANKS, WHETHER ON – STREET OR OFF – STREET, ONLY THE TAXIS THAT CAN BE ACCOMODATED IN THE DEMARCATED AREA MAY OCCUPY THE RANK, EXCESS VEHICLES MUST HOLD ELSEWHERE AT DESIGNATED HOLDING AREAS.

7.RANK PERMITS OR LETTERS OF AUTHORITY MUST BE PRODUCED IN RESPECT OF ALL RANKS IN MUNICIPAL AREAS, IN PARTICULAR MAJOR

7. HANK PERMITS OR LETTERS OF AUTHORITY MUST BE PRODUCED IN RESPECT OF ALL HANKS IN MUNICIPAL AREAS, IN PARTICULAR MAJOR TOWNS AND CITIES.

8. THE ALLOCATION OF ANY ROUTE OR PORTION OF A ROUTE IS SUBJECT TO THE CONDITION THAT IT HAS BEEN APPROVED AND ALLOCATED IN GOOD FAITH AND THAT SUCH ROUTE WILL BE INVALID SHOULD IT TRANSPIRE THAT THE ROUTE OR PORTION THEREOF WILL, OR HAS CAUSED CONFLICT DUE TO IT HAVING BEEN APPROVED BASED ON INCORRECT OR FALSE INFORMATION SUPPLIED TO THE BOARD OR AS A RESULT OF AN ERROR. IN SUCH INSTANCE THE OPERATING LICENCE MUST BE RETURNED TO THE BOARD FOR CORRECTION.

9.THE VEHICLE MUST BE COVERED BY MOTOR VEHICLE INSURANCE AS WELL AS PERSONAL LIABILITY INSURANCE



LGKZNG43-2023-JAN

1)	Application Number: APP0149261	2)	Gazette Number: LGKZNG43-2023-JAN
3)	Applicant: MK NKALA ID NO. 7511265659085 Association: TUGELA FERRY TAXI ASSOCIATION	4)	Applicant Address: P.O BOX 101 TUGELA FERRY 3010
5)	Existing Licence Holder: NOT APPLICABLE ID NO. NOT APPLICABLE	6)	Existing Licence Holder Address: NOT APPLICABLE
7)	Type of application: NEW OPERATING LICENCE	8)	Operating Licence Number: NOTAVAILABLE
9)	Vehicle Type: MINIBUS	10)	1 X 15 (SEATED) + 0 (STANDING)
11)	Region: UMZINYATHI		
12.1	196RCN8500T620 - FROM TUGELA FERRY TAXI RANK, TURN LEFT WITI MBANGWENI, OPHATE, OPHATE, THEN TURN LEFT WITH P73 TO R74, T WITH RETIEF, TURN LEFT WITH BELL STREET, TURN RIGHT WITH VOO WITH PASSENGERS USING THE SAME ROUTE.	THEN TURN R	RIGHT WITH R74 STRAIGHT TO RETIEF STREET, THEN TURN LEFT
12.2	196RCN8500T636 - FROM TUGELA FERRY TAXI RANK TURN LEFT INTO STATION, CARRY ON WITH R33 TO WILSON STREET TILL SECOND ROE TURN LEFT TO DUNDEE TAXI RANK, DROP OFF AND PICK UP AND RET	BOTS, TURN L	LEFT INTO WILSON STREET, TURN WITH VICTORIA STREET, THEN
12.3	196RCN8500T644 - FROM TUGELA FERRY TAXI RANK TURN LEFT INTO PASS MANDLENI, PICK UP AND DROP PASS KWAPARAFFINI STRAIGHT		
12.4	196RCN8500T660 - FROM TUGELA FERRY TAXI RANK TURN RIGHT INTO TURN LEFT WITH P281, PASS GUNJANA PICK AND DROP AT MILWENI A ROUTE		
12.5	2202C722068T10052777 - TUGELA FERRY TO PIETERMARITZBURG FROM APPROVED TAXI RANK IN TUGELA FERRY INTO R33 PASS GREY PIETERMARITZBURG TAXI RANK, RETURN ALONG FORWARD ROUTE II		S NEW HANOVER INTO OLD GREYTOWN ROAD INTO
12.6	2202DH2202C710052780 - TUGELA FERRY TO GREYTOWN FROM APPROVED TAXI RANK IN TUGELA FERRY INTO R33 ROADS, PAS ROUTE.	SS KEATES D	PRIFT - INTO GREYTOWN TAXI RANK RETURN ALONG THE SAME
12.7	2202DH2206LS10052782 - TUGELA FERRY TO DURBAN FROM APPROVED TAXI RANK IN TUGELA FERRY INTO R33 PASS GREY PASSENGERS ONLY AT PINETOWN M13, BACK INTO N3 INTO ALICE ST IN RESERVE.		



LGKZNG43-2023-JAN

1)	Application Number: APP0149262	2)	Gazette Number: LGKZNG43-2023-JAN
3)	Applicant: BV SOKHELA ID NO. 6903156084088 Association: TUGELA FERRY TAXI ASSOCIATION	4)	Applicant Address: P.O BOX 141 TUGELA FERRY 3010
5)	Existing Licence Holder: NOT APPLICABLE ID NO. NOT APPLICABLE	6)	Existing Licence Holder Address: NOT APPLICABLE
7)	Type of application: NEW OPERATING LICENCE	8)	Operating Licence Number: NOTAVAILABLE
9)	Vehicle Type: MINIBUS	10)	1 X 15 (SEATED) + 0 (STANDING)
11)	Region: UMZINYATHI		
12.1	196RCN8500T636 - FROM TUGELA FERRY TAXI RANK TURN LEFT INTO STATION, CARRY ON WITH R33 TO WILSON STREET TILL SECOND ROI TURN LEFT TO DUNDEE TAXI RANK, DROP OFF AND PICK UP AND RET	BOTŚ, TURN L	LEFT INTO WILSON STREET, TURN WITH VICTORIA STREET, THEN
12.2	196RCN8500T644 - FROM TUGELA FERRY TAXI RANK TURN LEFT INTO R33, FOLLOW R33, TURN RIGHT INTO P1272 PASS SIVIVANENI PICK AND DROP, PASS MANDLENI, PICK UP AND DROP PASS KWAPARAFFINI STRAIGHT TO MANDLENI DROP OFF AND PICK UP AND RETURN USING THE SAME ROUTE		
12.3	196RCN8500T660 - FROM TUGELA FERRY TAXI RANK TURN RIGHT INTO R33 PASS HOSPITAL, PASS NGIDI PICK UP AND DROP OFF PASS CWAKA THEN TURN LEFT WITH P281, PASS GUNJANA PICK AND DROP AT MILWENI AREA OR MZWENI AND RETURN WITH THE PASSENGERS USING THE SAME ROUTE		
12.4	2202C722068T10052777 - TUGELA FERRY TO PIETERMARITZBURG FROM APPROVED TAXI RANK IN TUGELA FERRY INTO R33 PASS GREYTOWN, PASS NEW HANOVER INTO OLD GREYTOWN ROAD INTO PIETERMARITZBURG TAXI RANK, RETURN ALONG FORWARD ROUTE IN REVERSE.		
12.5	2202DH1205GJ10052783 - TUGELA FERRY TO JOHANNESBURG: FROM APPROVED RANK IN TUGELA FERRY PASS POMEROY, DUNDEE PASS NEW CASTLE PASS VOLKSRUST, STANDERTON PASS BALFOUR INTO HEIDELBURG INTO N3 PROCEED TO JOHANNESBURG TAXI RANK OFFLOAD, LOAD AND RETURN ALONG THE FORWARD ROUTE IN RESERVE.		
12.6	2202DH2202DH00052781 - TUGELA FERRY TO POMEROY FROM APPROVED TAXI RANK IN TUGELA FERRY INTO R33 AND PROCI	EED TO POME	EROY TAXI RANK, RETURN ALONG THE SAME ROUTE.
12.7	2202DH2206LS10052782 - TUGELA FERRY TO DURBAN FROM APPROVED TAXI RANK IN TUGELA FERRY INTO R33 PASS GREY PASSENGERS ONLY AT PINETOWN M13, BACK INTO N3 INTO ALICE ST IN RESERVE.		



LGKZNG43-2023-JAN

1)	Application Number: APP0149265	2)	Gazette Number: LGKZNG43-2023-JAN
3)	Applicant: BV SOKHELA ID NO. 6903156084088 Association: TUGELA FERRY TAXI ASSOCIATION	4)	Applicant Address: P.O BOX 141 TUGELA FERRY 3010
5)	Existing Licence Holder: NOT APPLICABLE ID NO. NOT APPLICABLE	6)	Existing Licence Holder Address: NOT APPLICABLE
7)	Type of application: NEW OPERATING LICENCE	8)	Operating Licence Number: NOTAVAILABLE
9)	Vehicle Type: MINIBUS	10)	1 X 15 (SEATED) + 0 (STANDING)
11)	Region: UMZINYATHI		
12.1	196RCN8500T636 - FROM TUGELA FERRY TAXI RANK TURN LEFT INTO F STATION, CARRY ON WITH R33 TO WILSON STREET TILL SECOND ROBO TURN LEFT TO DUNDEE TAXI RANK, DROP OFF AND PICK UP AND RETU	OTŚ, TURN L	LEFT INTO WILSON STREET, TURN WITH VICTORIA STREET, THEN
12.2	196RCN8500T644 - FROM TUGELA FERRY TAXI RANK TURN LEFT INTO F PASS MANDLENI, PICK UP AND DROP PASS KWAPARAFFINI STRAIGHT		
12.3	196RCN8500T660 - FROM TUGELA FERRY TAXI RANK TURN RIGHT INTO R33 PASS HOSPITAL, PASS NGIDI PICK UP AND DROP OFF PASS CWAKA THEN TURN LEFT WITH P281, PASS GUNJANA PICK AND DROP AT MILWENI AREA OR MZWENI AND RETURN WITH THE PASSENGERS USING THE SAME ROUTE		
12.4	2202C722068T10052777 - TUGELA FERRY TO PIETERMARITZBURG FROM APPROVED TAXI RANK IN TUGELA FERRY INTO R33 PASS GREYTOWN, PASS NEW HANOVER INTO OLD GREYTOWN ROAD INTO PIETERMARITZBURG TAXI RANK, RETURN ALONG FORWARD ROUTE IN REVERSE.		
12.5	2202DH1205GJ10052783 - TUGELA FERRY TO JOHANNESBURG: FROM APPROVED RANK IN TUGELA FERRY PASS POMEROY,DUNDEE P HEIDELBURG INTO N3 PROCEED TO JOHANNESBURG TAXI RANK OFFLO		
12.6	2202DH2202DH00052781 - TUGELA FERRY TO POMEROY FROM APPROVED TAXI RANK IN TUGELA FERRY INTO R33 AND PROCES	ED TO POME	EROY TAXI RANK, RETURN ALONG THE SAME ROUTE.
12.7	2202DH2206LS10052782 - TUGELA FERRY TO DURBAN FROM APPROVED TAXI RANK IN TUGELA FERRY INTO R33 PASS GREYT PASSENGERS ONLY AT PINETOWN M13, BACK INTO N3 INTO ALICE STR IN RESERVE.		
12.8	KZPRERC2712260 - FROM TUGELA FERRY TAXI RANK TURN LEFT INTO OPHATHE AREA THEN TURN LEFT INT R74 PASS MHLUMBA, PASS BUSA LEFT INTO BELL STREET AND TURN LEFT INTO VALLEY STREET,TURN F	ANI, PASS KI	WA-NHLIWE TURN INTO REIEF STRAIGHT TO WEENEN THEN TURN



LGKZNG43-2023-JAN

1)	Application Number: APP0149266	2)	Gazette Number: LGKZNG43-2023-JAN
3)	Applicant: SA MDLALOSE ID NO. 7008225677083 Association: TUGELA FERRY TAXI ASSOCIATION	4)	Applicant Address: P.O BOX 6034 TUGELA FERRY KWAZULU-NATAL
5)	Existing Licence Holder: NOT APPLICABLE ID NO. NOT APPLICABLE	6)	3010 Existing Licence Holder Address: NOT APPLICABLE
7)	Type of application: NEW OPERATING LICENCE	8)	Operating Licence Number: NOTAVAILABLE
9)	Vehicle Type: MINIBUS	10)	1 X 14 (SEATED) + 0 (STANDING)
11)	Region: UMZINYATHI		
12.1	196RCN8500T620 - FROM TUGELA FERRY TAXI RANK, TURN LEFT WITH R33 TO KWA-KOPI, THEN KWAKOPI TURN RIGHT WITH P128 PASS MBANGWENI, OPHATE, OPHATE, THEN TURN LEFT WITH P73 TO R74, THEN TURN RIGHT WITH R74 STRAIGHT TO RETIEF STREET, THEN TURN LEFT WITH RETIEF, TURN LEFT WITH BELL STREET, TURN RIGHT WITH VOORTREKKER STREET TO WEENEN TAXI RANK DROP OFF AND RETURN BACK WITH PASSENGERS USING THE SAME ROUTE.		
12.2	196RCN8500T636 - FROM TUGELA FERRY TAXI RANK TURN LEFT INTO R33, FOLLOW R33 PASS CWAKA, PASS POMEROY, PASS HELPMEKAAR POLICE STATION, CARRY ON WITH R33 TO WILSON STREET TILL SECOND ROBOTS, TURN LEFT INTO WILSON STREET, TURN WITH VICTORIA STREET, THEN TURN LEFT TO DUNDEE TAXI RANK, DROP OFF AND PICK UP AND RETURN BACK WITH PASSENGERS USING THE SAME ROUTE.		
12.3	196RCN8500T644 - FROM TUGELA FERRY TAXI RANK TURN LEFT INTO R33, FOLLOW R33, TURN RIGHT INTO P1272 PASS SIVIVANENI PICK AND DROI PASS MANDLENI, PICK UP AND DROP PASS KWAPARAFFINI STRAIGHT TO MANDLENI DROP OFF AND PICK UP AND RETURN USING THE SAME ROUT		
12.4	196RCN8500T660 - FROM TUGELA FERRY TAXI RANK TURN RIGHT INTO R33 PASS HOSPITAL, PASS NGIDI PICK UP AND DROP OFF PASS CWAKA THEN TURN LEFT WITH P281, PASS GUNJANA PICK AND DROP AT MILWENI AREA OR MZWENI AND RETURN WITH THE PASSENGERS USING THE SAME ROUTE		
12.5	2202C722068T10052777 - TUGELA FERRY TO PIETERMARITZBURG FROM APPROVED TAXI RANK IN TUGELA FERRY INTO R33 PASS GREYTOWN, PASS NEW HANOVER INTO OLD GREYTOWN ROAD INTO PIETERMARITZBURG TAXI RANK, RETURN ALONG FORWARD ROUTE IN REVERSE.		
12.6	2202DH1205GJ10052783 - TUGELA FERRY TO JOHANNESBURG: FROM APPROVED RANK IN TUGELA FERRY PASS POMEROY, DUNDEE PASS NEW CASTLE PASS VOLKSRUST, STANDERTON PASS BALFOUR INTO HEIDELBURG INTO N3 PROCEED TO JOHANNESBURG TAXI RANK OFFLOAD, LOAD AND RETURN ALONG THE FORWARD ROUTE IN RESERVE.		
12.7	2202DH2202C710052780 - TUGELA FERRY TO GREYTOWN FROM APPROVED TAXI RANK IN TUGELA FERRY INTO R33 ROADS, PASS KE ROUTE.	ATES D	RIFT - INTO GREYTOWN TAXI RANK RETURN ALONG THE SAME
12.8	2202DH2202DH00052781 - TUGELA FERRY TO POMEROY FROM APPROVED TAXI RANK IN TUGELA FERRY INTO R33 AND PROCEED TO	О РОМЕ	EROY TAXI RANK, RETURN ALONG THE SAME ROUTE.
12.9	2202DH2206LS10052782 - TUGELA FERRY TO DURBAN FROM APPROVED TAXI RANK IN TUGELA FERRY INTO R33 PASS GREYTOWI PASSENGERS ONLY AT PINETOWN M13, BACK INTO N3 INTO ALICE STREET IN RESERVE.		



# **GAZETTE**

LGKZNG43-2023-JAN

MBANGWENI, OPHATE, OPHATE, THEN TURN LEFT WITH P73 TO R74, THEN TURN RIGHT WITH R74 STRAIGHT TO RETIEF ST. WITH RETIEF, TURN LEFT WITH BELL STREET, TURN RIGHT WITH VOORTREKKER STREET TO WEENEN TAXI RANK DROP OF WITH PASSENGERS USING THE SAME ROUTE.  12.2 196RCN8500T636 - FROM TUGELA FERRY TAXI RANK TURN LEFT INTO R33, FOLLOW R33 PASS CWAKA, PASS POMEROY, PASTATION, CARRY ON WITH R33 TO WILSON STREET TILL SECOND ROBOTS, TURN LEFT INTO WILSON STREET, TURN WITH VURN LEFT TO DUNDEE TAXI RANK, DROP OFF AND PICK UP AND RETURN BACK WITH PASSENGERS USING THE SAME ROLLOW PASS MANDLENI, PICK UP AND DROP PASS KWAPARAFFINI STRAIGHT TO MANDLENI DROP OFF AND PICK UP AND RETURN PASS MANDLENI, PICK UP AND DROP PASS KWAPARAFFINI STRAIGHT INTO R33 PASS HOSPITAL, PASS NGIDI PICK UP AND DROP TURN LEFT WITH P281, PASS GUNJANA PICK AND DROP AT MILWENI AREA OR MZWENI AND RETURN WITH THE PASSENGEI ROUTE  12.5 2202C722068T10052777 - TUGELA FERRY TO PIETERMARITZBURG			
ID NO. 9712175940080 Association: TUGELA FERRY TAXI ASSOCIATION  Existing Licence Holder: NOT APPLICABLE ID NO. NOT APPLICABLE  7) Type of application: NEW OPERATING LICENCE 9) Vehicle Type: MINIBUS 10) 1 X 15 (SEATED) + 0 (STANDING)  11) Region: UMZINYATHI  12.1   196RCN8500T620 - FROM TUGELA FERRY TAXI RANK, TURN LEFT WITH R33 TO KWA-KOPI, THEN KWAKOPI TURN RIGHT WITH WITH RETIEF, TURN LEFT WITH BELL STREET, TURN RIGHT WITH VOORTREKKER STREET TO WEENEN TAXI RANK DROP OF WITH PASSENGERS USING THE SAME ROUTE.  12.2   196RCN8500T636 - FROM TUGELA FERRY TAXI RANK TURN LEFT INTO R33, FOLLOW R33 PASS CWAKA, PASS POMEROY, PASTATION, CARRY ON WITH R33 TO WILSON STREET, TURN RIGHT WITH NEFT WITH DELL STREET TO WILSON STREET, TURN WITH VURN LEFT WITH BASENGERS USING THE SAME ROUTE.  12.3   196RCN8500T644 - FROM TUGELA FERRY TAXI RANK TURN LEFT INTO R33, FOLLOW R33, TURN RIGHT INTO P1272 PASS SIV PASS MANDLENI, PICK UP AND DROP PASS KWAPARAFFINI STRAIGHT TO MANDLENI DROP OFF AND PICK UP AND RETURN BACK WITH PASSENGERS USING THE SAME ROUTE.  12.4   196RCN8500T644 - FROM TUGELA FERRY TAXI RANK TURN LEFT INTO R33, FOLLOW R33, TURN RIGHT INTO P1272 PASS SIV PASS MANDLENI, PICK UP AND DROP PASS KWAPARAFFINI STRAIGHT TO MANDLENI DROP OFF AND PICK UP AND RETURN LEFT WITH P281, PASS GUNJANA PICK AND DROP AT MILWENI AREA OR MZWENI AND RETURN WITH THE PASSENGEI ROUTE  12.5   2202C722068T10052777 - TUGELA FERRY TO PIETERMARITZBURG	JAN		
7) Type of application: NEW OPERATING LICENCE 8) Operating Licence Number: NOTAN 9) Vehicle Type: MINIBUS 10) 1 X 15 (SEATED) + 0 (STANDING) 11) Region: UMZINYATHI 12.1 196RCN8500T620 - FROM TUGELA FERRY TAXI RANK, TURN LEFT WITH R33 TO KWA-KOPI, THEN KWAKOPI TURN RIGHT WITH MBANGWENI, OPHATE, OPHATE, THEN TURN LEFT WITH P73 TO R74, THEN TURN RIGHT WITH PASSENGERS USING THE SAME ROUTE. 12.2 196RCN8500T636 - FROM TUGELA FERRY TAXI RANK TURN LEFT INTO R33, FOLLOW R33 PASS CWAKA, PASS POMEROY, PASTATION, CARRY ON WITH R33 TO WILSON STREET TILL SECOND ROBOTS, TURN LEFT INTO WILSON STREET, TURN WITH TURN LEFT TO DUNDEE TAXI RANK, DROP OFF AND PICK UP AND RETURN BACK WITH PASSENGERS USING THE SAME ROL 12.3 196RCN8500T644 - FROM TUGELA FERRY TAXI RANK TURN LEFT INTO R33, FOLLOW R33, TURN RIGHT INTO P1272 PASS SIV PASS MANDLENI, PICK UP AND DROP PASS KWAPARAFFINI STRAIGHT TO MANDLENI DROP OFF AND PICK UP AND RETURN 196RCN8500T660 - FROM TUGELA FERRY TAXI RANK TURN RIGHT INTO R33 PASS HOSPITAL, PASS NGIDI PICK UP AND DRO TURN LEFT WITH P281, PASS GUNJANA PICK AND DROP AT MILWENI AREA OR MZWENI AND RETURN WITH THE PASSENGEI 12.5 2202C722068T10052777 - TUGELA FERRY TO PIETERMARITZBURG			
9) Vehicle Type: MINIBUS 10) 1 X 15 (SEATED) + 0 (STANDING) 11) Region: UMZINYATHI  12.1   196RCN8500T620 - FROM TUGELA FERRY TAXI RANK, TURN LEFT WITH R33 TO KWA-KOPI, THEN KWAKOPI TURN RIGHT WITH MBANGWENI, OPHATE, OPHATE, THEN TURN LEFT WITH P73 TO R74, THEN TURN RIGHT WITH R74 STRAIGHT TO RETIEF STIWITH RETIEF, TURN LEFT WITH BELL STREET, TURN RIGHT WITH VOORTREKKER STREET TO WEENEN TAXI RANK DROP OF WITH PASSENGERS USING THE SAME ROUTE.  12.2   196RCN8500T636 - FROM TUGELA FERRY TAXI RANK TURN LEFT INTO R33, FOLLOW R33 PASS CWAKA, PASS POMEROY, PASTATION, CARRY ON WITH R33 TO WILSON STREET TILL SECOND ROBOTS, TURN LEFT INTO WILSON STREET, TURN WITH YURN LEFT TO DUNDEE TAXI RANK, DROP OFF AND PICK UP AND RETURN BACK WITH PASSENGERS USING THE SAME ROL  12.3   196RCN8500T644 - FROM TUGELA FERRY TAXI RANK TURN LEFT INTO R33, FOLLOW R33, TURN RIGHT INTO P1272 PASS SIV PASS MANDLENI, PICK UP AND DROP PASS KWAPARAFFINI STRAIGHT TO MANDLENI DROP OFF AND PICK UP AND RETURN  12.4   196RCN8500T660 - FROM TUGELA FERRY TAXI RANK TURN RIGHT INTO R33 PASS HOSPITAL, PASS NGIDI PICK UP AND DROP TURN LEFT WITH P281, PASS GUNJANA PICK AND DROP AT MILWENI AREA OR MZWENI AND RETURN WITH THE PASSENGE! ROUTE  12.5   2202C722068T10052777 - TUGELA FERRY TO PIETERMARITZBURG			
<ul> <li>11) Region: UMZINYATHI</li> <li>12.1 196RCN8500T620 - FROM TUGELA FERRY TAXI RANK, TURN LEFT WITH R33 TO KWA-KOPI, THEN KWAKOPI TURN RIGHT WITH MBANGWENI, OPHATE, OPHATE, THEN TURN LEFT WITH P73 TO R74, THEN TURN RIGHT WITH R74 STRAIGHT TO RETIEF STWITH RETIEF, TURN LEFT WITH BELL STREET, TURN RIGHT WITH VOORTREKKER STREET TO WEENEN TAXI RANK DROP OF WITH PASSENGERS USING THE SAME ROUTE.</li> <li>12.2 196RCN8500T636 - FROM TUGELA FERRY TAXI RANK TURN LEFT INTO R33, FOLLOW R33 PASS CWAKA, PASS POMEROY, PASTATION, CARRY ON WITH R33 TO WILSON STREET TILL SECOND ROBOTS, TURN LEFT INTO WILSON STREET, TURN WITH YURN LEFT TO DUNDEE TAXI RANK, DROP OFF AND PICK UP AND RETURN BACK WITH PASSENGERS USING THE SAME ROL</li> <li>12.3 196RCN8500T644 - FROM TUGELA FERRY TAXI RANK TURN LEFT INTO R33, FOLLOW R33, TURN RIGHT INTO P1272 PASS SIV PASS MANDLENI, PICK UP AND DROP PASS KWAPARAFFINI STRAIGHT TO MANDLENI DROP OFF AND PICK UP AND RETURN</li> <li>12.4 196RCN8500T660 - FROM TUGELA FERRY TAXI RANK TURN RIGHT INTO R33 PASS HOSPITAL, PASS NGIDI PICK UP AND DROT TURN LEFT WITH P281, PASS GUNJANA PICK AND DROP AT MILWENI AREA OR MZWENI AND RETURN WITH THE PASSENGEI ROUTE</li> <li>12.5 2202C722068T10052777 - TUGELA FERRY TO PIETERMARITZBURG</li> </ul>	VAILABLE		
<ul> <li>12.1 196RCN8500T620 - FROM TUGELA FERRY TAXI RANK, TURN LEFT WITH R33 TO KWA-KOPI, THEN KWAKOPI TURN RIGHT WITH MBANGWENI, OPHATE, OPHATE, THEN TURN LEFT WITH P73 TO R74, THEN TURN RIGHT WITH R74 STRAIGHT TO RETIEF ST WITH RETIEF, TURN LEFT WITH BELL STREET, TURN RIGHT WITH VOORTREKKER STREET TO WEENEN TAXI RANK DROP OF WITH PASSENGERS USING THE SAME ROUTE.</li> <li>12.2 196RCN8500T636 - FROM TUGELA FERRY TAXI RANK TURN LEFT INTO R33, FOLLOW R33 PASS CWAKA, PASS POMEROY, PASTATION, CARRY ON WITH R33 TO WILSON STREET TILL SECOND ROBOTS, TURN LEFT INTO WILSON STREET, TURN WITH Y TURN LEFT TO DUNDEE TAXI RANK, DROP OFF AND PICK UP AND RETURN BACK WITH PASSENGERS USING THE SAME ROL</li> <li>12.3 196RCN8500T644 - FROM TUGELA FERRY TAXI RANK TURN LEFT INTO R33, FOLLOW R33, TURN RIGHT INTO P1272 PASS SIV PASS MANDLENI, PICK UP AND DROP PASS KWAPARAFFINI STRAIGHT TO MANDLENI DROP OFF AND PICK UP AND RETURN</li> <li>12.4 196RCN8500T660 - FROM TUGELA FERRY TAXI RANK TURN RIGHT INTO R33 PASS HOSPITAL, PASS NGIDI PICK UP AND DROT TURN LEFT WITH P281, PASS GUNJANA PICK AND DROP AT MILWENI AREA OR MZWENI AND RETURN WITH THE PASSENGEI ROUTE</li> <li>12.5 2202C722068T10052777 - TUGELA FERRY TO PIETERMARITZBURG</li> </ul>			
MBANGWENI, OPHATE, OPHATE, THEN TURN LEFT WITH P73 TO R74, THEN TURN RIGHT WITH R74 STRAIGHT TO RETIEF ST. WITH RETIEF, TURN LEFT WITH BELL STREET, TURN RIGHT WITH VOORTREKKER STREET TO WEENEN TAXI RANK DROP OF WITH PASSENGERS USING THE SAME ROUTE.  12.2 196RCN8500T636 - FROM TUGELA FERRY TAXI RANK TURN LEFT INTO R33, FOLLOW R33 PASS CWAKA, PASS POMEROY, PA STATION, CARRY ON WITH R33 TO WILSON STREET TILL SECOND ROBOTS, TURN LEFT INTO WILSON STREET, TURN WITH Y TURN LEFT TO DUNDEE TAXI RANK, DROP OFF AND PICK UP AND RETURN BACK WITH PASSENGERS USING THE SAME ROL  12.3 196RCN8500T644 - FROM TUGELA FERRY TAXI RANK TURN LEFT INTO R33, FOLLOW R33, TURN RIGHT INTO P1272 PASS SIV PASS MANDLENI, PICK UP AND DROP PASS KWAPARAFFINI STRAIGHT TO MANDLENI DROP OFF AND PICK UP AND RETURN  12.4 196RCN8500T660 - FROM TUGELA FERRY TAXI RANK TURN RIGHT INTO R33 PASS HOSPITAL, PASS NGIDI PICK UP AND DRO TURN LEFT WITH P281, PASS GUNJANA PICK AND DROP AT MILWENI AREA OR MZWENI AND RETURN WITH THE PASSENGEI ROUTE  12.5 2202C722068T10052777 - TUGELA FERRY TO PIETERMARITZBURG			
STATION, CARRY ON WITH R33 TO WILSON STREET TILL SECOND ROBOTS, TURN LEFT INTO WILSON STREET, TURN WITH N TURN LEFT TO DUNDEE TAXI RANK, DROP OFF AND PICK UP AND RETURN BACK WITH PASSENGERS USING THE SAME ROL  12.3 196RCN8500T644 - FROM TUGELA FERRY TAXI RANK TURN LEFT INTO R33, FOLLOW R33, TURN RIGHT INTO P1272 PASS SIV PASS MANDLENI, PICK UP AND DROP PASS KWAPARAFFINI STRAIGHT TO MANDLENI DROP OFF AND PICK UP AND RETURN  12.4 196RCN8500T660 - FROM TUGELA FERRY TAXI RANK TURN RIGHT INTO R33 PASS HOSPITAL, PASS NGIDI PICK UP AND DRO TURN LEFT WITH P281, PASS GUNJANA PICK AND DROP AT MILWENI AREA OR MZWENI AND RETURN WITH THE PASSENGEI ROUTE  12.5 2202C722068T10052777 - TUGELA FERRY TO PIETERMARITZBURG	MBANGWENI, OPHATE, OPHATE, THEN TURN LEFT WITH P73 TO R74, THEN TURN RIGHT WITH R74 STRAIGHT TO RETIEF STREET, THEN TURN LEFT WITH RETIEF, TURN LEFT WITH BELL STREET, TURN RIGHT WITH VOORTREKKER STREET TO WEENEN TAXI RANK DROP OFF AND RETURN BACK		
PASS MANDLENI, PICK UP AND DROP PASS KWAPARAFFINI STRAIGHT TO MANDLENI DROP OFF AND PICK UP AND RETURN  12.4 196RCN8500T660 - FROM TUGELA FERRY TAXI RANK TURN RIGHT INTO R33 PASS HOSPITAL, PASS NGIDI PICK UP AND DRO TURN LEFT WITH P281, PASS GUNJANA PICK AND DROP AT MILWENI AREA OR MZWENI AND RETURN WITH THE PASSENGEI ROUTE  12.5 2202C722068T10052777 - TUGELA FERRY TO PIETERMARITZBURG	VICTORIA STREET, THEN		
TURN LEFT WITH P281, PASS GUNJANA PICK AND DROP AT MILWENI AREA OR MZWENI AND RETURN WITH THE PASSENGEI ROUTE  12.5 2202C722068T10052777 - TUGELA FERRY TO PIETERMARITZBURG			
FROM APPROVED TAXI RANK IN TUGELA FERRY INTO R33 PASS GREYTOWN, PASS NEW HANOVER INTO OLD GREYTOWN ROAD INTO PIETERMARITZBURG TAXI RANK, RETURN ALONG FORWARD ROUTE IN REVERSE.			
12.6 2202DH1205GJ10052783 - TUGELA FERRY TO JOHANNESBURG: FROM APPROVED RANK IN TUGELA FERRY PASS POMEROY, DUNDEE PASS NEW CASTLE PASS VOLKSRUST, STANDERTON I HEIDELBURG INTO N3 PROCEED TO JOHANNESBURG TAXI RANK OFFLOAD, LOAD AND RETURN ALONG THE FORWARD ROL			
12.7 2202DH2202C710052780 - TUGELA FERRY TO GREYTOWN FROM APPROVED TAXI RANK IN TUGELA FERRY INTO R33 ROADS, PASS KEATES DRIFT - INTO GREYTOWN TAXI RANK RETURN ROUTE.	JRN ALONG THE SAME		
12.8 2202DH2202DH00052781 - TUGELA FERRY TO POMEROY FROM APPROVED TAXI RANK IN TUGELA FERRY INTO R33 AND PROCEED TO POMEROY TAXI RANK, RETURN ALONG THE SA	AME ROUTE.		
	2202DH2206LS10052782 - TUGELA FERRY TO DURBAN FROM APPROVED TAXI RANK IN TUGELA FERRY INTO R33 PASS GREYTOWN PASS NEW HANOVER INTO OLD GREYTOWN ROAD INTO N3 DROP OFF PASSENGERS ONLY AT PINETOWN M13, BACK INTO N3 INTO ALICE STREET DROP AND LOAD PASSENGERS, RETURN ALONG THE FORWARD ROUTE		

2)

4)



### GAZETTE

LGKZNG43-2023-JAN

**REGION: ALL** 

Application Number: APP0149277 1)

3) Applicant: CS NTOMBELA ID NO. 7209025658089

Association: DAMBUZA TAXI ASSOCIATION

Existing Licence Holder: RT NGCOBO 5)

ID NO. 6611090524081

**Existing Licence Holder Address:** 6)

P O BOX 409 EDENDALE KWAZULU NATAL 3217

Applicant Address:

**PIETERMARITZBURG** 

1091 UNIT 18

IMBALI

3217

Type of application: NORMAL TRANSFER 7)

Vehicle Type: MINIBUS 9) Region: UMGUNGUNDLOVU

Operating Licence Number: LGKZN0403001827 8)

Gazette Number: LGKZNG43-2023-JAN

1 X 15 (SEATED) + 15 (STANDING) 10)

12.1 22068T22068T00051985 - CHARTER SERVICE

FROM DAMBUZA TAXI RANK TO POINT WITH THE KZN ONLY. NO PICKING UP OR SETTING DOWN OF PASSENGERS EN ROUTE.

12.2 22069C22068T00055648 - DAMBUZA TO PROFESSOR NYEMBEZI (SYMONS CENTRE) TAXI TERMINAL

11)

DAMBUZA INBOUND: FROM DAMBUZA – JOBE BUTCHERY (KPE0016) TO PROFESSOR NYEMBEZI (SYMONS CENTRE) TAXI TERMINAL (KPC0093). ROUTE: DAMBUZA, MACHIBINI, MR7, MOSES MABHIDA (EDENDALE), LANGALIBALELE (LONGMARKET), BOSHOFF.

OUTBOUND: FROM PROFESSOR NYMBEZI (SYMONS CENTRE) TAXI TERMINAL (KPC0093) TO DAMBUZA – JOBE BUTCHERY (KPE0016). ROUTE: PIETERMARITZBURG, PINE, MOSES MABHIDA (EDENDALE), MR7, MACHIBISA, DAMBUZA.

INBOUND: DAMBUZA, MACHIBINI, MR7, MOSES MABHIDA (EDENDALE), LANGALIBALELE (LONGAMARKET), RETIEF, CHURCH. B. DAMBUZA, MACHIBISA, MR7, MOSES MABHIDA (EDENDALE), LANGALIBALELE (LONGMARKET). C. PIETERMARITZ, GARFIELD, CHURCH DAMBUZA, MACHIBISA, MR7, MOSES MABHIDA, (EDENDALE), LANGALIBALELE(LONGMARKET), PIETERMARITZ,

SYMONS, CHURCH, BOSHOFI

OUTBOUND: PIETERMARITZ, WEST STREET BUS/TAXI STATION, WEST JABU NDLOVU (LOOP), MOSES MABHIDA (EDENDALE), MR7, MACHIBISA, DAMBUZA

DAMBUZA. B. PIETERMARITZ, WEST STREET BUS/TAXI STATION, WEST, BURGER, MOSESE MABHIDA (EDENDALE), MR7, MACHIBISA, DAMBUZA. C. PIETERMARITZ, WEST STREET BUS/TAXI STATION, WEST, PRINCE ALFRED, CAMPSDRIFT, MOSES MABHIDA (EDENDALE), MR7, MACHIBISA, DAMBUZA

RESTRICTIONS

THE OFF-LOADING OF PASSENGERS ALONG MR7 ONLY PERMITTED BETWEEN THE CALUZA ROAD AND MACHIBISA ROAD INTERSECTION (INBOUND ROUTE AND OUTBOUND ROUTE). ON THIS SECTION OF THE ROUTE THE LOADING OF PASSENGERS IS NOT PERMITTED.

22068T22068T00055653 - DAMBUZA TO PROFESSOR NYEMBEZI (SYMONS CENTRE) TAXI TERMINAL 12.3

INBOUND: FROM DAMBUZA-JOBE BUTCHERY KPE001 TO PROFESSOR NYEMBEZI (SYMONS CENTRE) TAXI TERMINAL (KPC0093).
ROUTE: DAMBUZA, UNNAMED ROAD, H1, HH2, MACHIBISA, MR7, MOSES MABHIDA (EDENDALE), LANGALIBALELE (LONGAMARKET), BOSHOFF.

OUTBOUND: FROM PIETERMARTZ, PINE, MOSES MABHIDA (EDENDALE), MR7, MACHIBISA, HH2 H1, UNNAMED ROAD, DAMBUZA

ALTERNATE ROUTING

A. DAMBUZA, UNNAMED ROAD, H1, HH2, MACHIBISA, MR7, MOSES MABHIDA (EDENDALE), LANGALIBALELE (LONGMARKET), RETIEF, CHURCH.

B. DAMBUZA, UNNAMED ROAD, H1, HH2, MACHIBISA, MR7, MOSES MABHIDA (EDENDALE), LANGALIBALELE (LONGMARKET), RETIEF, PIETERMARITZ, BOURKE, CHURCH.

C. DAMBUZA, UNNAMED ROAD, H1, HH2, MACHIBISA, MR7, MOSES MABHIDA (EDENDALE), LANGALIBALELE (LONGMARKET), RETIEF, CHURCH, PIETERMARTZ, SYMONS, CHURCH, BOSHOFF.

OUTBOUND: A. PIETERMARITZ, WEST STREET BUS/TAXI STATION, WEST, JABU NDLOVU (LOOP), MOSES MABHIDA (EDENDALE), MR7, MACHIBISA, HH2, H1, UNNAMED ROAD, DAMBUZA.

B. PIETERMARITZ, WEST STREET BUS/TAXI STATION, WEST, BURGER, MOSES MABHIDA (EDENDALE), MR7, MACHIBISA, HH2, H1, UNNAMED ROAD, DAMBUZA.

C. PIETERMARTZ, WET STREET BUS/TAXI STATION, WEST, PRINCE ALFRED, CAMPSDRIFT, MOSES MABHIDA (EDENDALE), MR7, MACHIBISA, HH2, H1, UNNAMED ROAD, DAMBUZA.

RESTRICTIONS

THE OFF-LOADING OF PASSENGERS ALONG MR7 ONLY PERMITTED BETWEEN THE CALUZA ROAD AND MACHIBISA ROAD INTERSECTIONS (INBOUNDING ROUTE AND OUTBOUND ROUTE). ON THIS SECTION OF THE ROUTE THE LOADING OF PASSENGERS IS NOT PERMITTED.



LGKZNG43-2023-JAN

**REGION: ALL** 

12.4 22068T22068T00055654 - DAMBUZA TO PROFESSOR NYEMBEZI (SYMONS CENTRE) TAXI TERMINAL

#### **ESITEBISINI**

ROM: DAMBUZA-JOBE BUTCHERY (KPE0016) TO PROFESSOR NYEMBEZI (SYMONS CENTRE) TAXI TERMINAL (KPC0093).

INBOUND ROUTE: DAMBUZA, SITEBHISINI, MR7, MABHIDA (EDENDALE), LANGALIBALELE (LONGMARKET), BOSHOFF,

OUTBOUND FROM: PROFESSOR NYEMBEZI (SYMONS CENTRE) TAXI TERMINAL (KPC0093) TO (DESTINATION): DAMBUZA-JOBE BUTCHERY (KPE0016). ROUTE: PIETERMARITZ, PINE, MOSES MABHIDA (EDENDALE), MR7, SITEBHISINI, DAMBUZA.

#### ALTERNATE ROUTING

INBOUND
A. DAMBUZA, SITEBHISINI, MR7, MOSES MABHIDA (EDENDALE), LANGALIBALELE (LONGAMARKET), RETIEF CHURCH.
B. DAMBUZA, SITEBHISINI, MR7, MOSES MABHIDA (EDENDALE), LANGALIBALELE (LONGMARKET), RETIEF, PIETERMARITZ
C. DAMBUZA, SITEBHISINI,MR7, MOSES MABHIDA (EDENDALE), LANGALIBALELE (LONGMARKET), RETIEF PIETERMARITZ, SYMONS, CHURCH,

BOSHOFF

#### OUTBOUND

A. PIETERMARTZ, WEST STREET BUS?TAXI STATION, WEST, JABU NDLOVU (LOOP). MOSES MABHIDA (EDENDALE), MR7, SITEBHISINI, DAMBUZA.
B. PIETERMARITZ, WEST STREET BUS/TAXI STATION, WET, BURGER, MOSES MABHIDA (EDENDALE), MR7, SITEBHISINI, DAMBUZA.
C. PIETERMARITZ, WEST STREET BUS/TAXI STATION, WEST, PRINCE ALFRED, CAMPSDRIFT, MOSES MABHIDA (EDENDALE), MR7, SITEBHISINI,

C. PIETELL. DAMBUZA.

RESTRICTIONSTHE OFF-LOADING OF PASSENGERS ALONG MR7 ONLY PERMITTED BETWEEN THE CALUZA ROAD AND MACHIBISA ROAD INTERSECTIONS (INBOUND ROUTE AND OUTBOUND ROUTE). ON THIS SECTION OF THE ROUTE THE LOADING OF PASSENGERS IS NOT PERMITTED.

22069C22068T00055652 - DAMBUZA TO PROFESSOR NYEMBEZI (SYMONS CENTRE) TAXI TERMINAL 12.5

INBOUND: FROM DAMBUZA JOE BUTCHERY (KPE0016) TO PROFESSOR NYEMBEZI (SYMONS CENTRE) TAXI TERMINAL (KPC0093).
ROUTE: DAMBUZA, MACHIBISA, NANTSHI, UNNMAED ROAD, HH6, HH5, V771, MACHIBISA, HADEBE, LEFT MOUNT PATRIDGE, RIGHT PATA, MACHABISA, MR7, MOSES MABHIDA (EDENDALE), LANGALIBALELE (LONGMARKET), BOSHOFF.

#### OUTBOUND.

FROM PROFESSOR NYEMBEZI (SYMONS CENTRE) TAXI TERMINAL (KPC0093) TO DAMBUZA-JOBE BUTCHEY (KPE0016).
ROUTE: PITERMARITZ, PINE, MOSES, MABHIDA, (EDENDALE) MR7, MACHIBISA, NANTSHI, UNNAMED ROAD, HH6, HH5, V771, MACHUBISA, HADEBE,
LEFT MOUNT PATRIDGE, RIGHT PATA, MACHIBISA, DAMBUZA.

### ALTERNATE ROUTINGS

### INBOUND

A. DAMBUZA, MACHIBISA, NANTSHI, UNNMAED ROAD, HH6, HH5, V771, MACHIBISA. HADEBE, LEFT MOUNT PATRIDGE, RIGHT PATA, MACHIBISA, MR7, MOSES MABHIDA (EDENDALE), (LONGMARKET), RIETIEF, CHURCH.

B. DAMBUZA, MACHIBISA, NANTSHI, UNNMAED ROAD, HH6, HH5, V771, MACHIBISA, HADEBE, LEFT MOUNT PATRIDGE, RIGHT PATA, MACHIBISA, MR7, MOSES MABHIDA (EDENDALE), LANGALIBALELE (LONGAMARKET), RETIEF, PIETERMARITZ, SYMONS, CHURCH, BOSHOFF

C. DAMBUZA, MACHIBISA, NATSHI, UNNAMED ROAD PATRIDGE, RIGHT PATA, MACHIBISA, MR7, MOSES MABHIDA (EDENDALE), LANGALIBALELE (LONGMARKET), RETIEF, PIETERMARITZ, STMONS, CHURCH, BOSHOFF.

A. PIETERMARITZ, WEST STREET BUS /TAXI STATION, WEST, JABU NDLOVU (LOOP), MOSES MABHIDA (EDENDALE), MR7, MACHIBISA, NANSTHI, UNNAMED ROAD, HH6, HH5, V771, MACHIBISA, HADEBE, LEFT MOUNT PATRIDGE, RIGHT PATA, MACHIBISA, DAMBUZA.

B. PIETERMARITZ, WEST STREET BUS/TAXI STATION, WET,BURGER, MOSES MABHIDA (EDENDALE), MR7, MACHIBISA, NANTSHI, UNNAMED ROAD, HH6, HH5, V771, MACHIBISA, HADEBE, LEFT MOUNT PATRIDGE, RIGHT PATA, MACHIBISA, DAMBUZA.

C. PIETERMARITZ, WEST STREET BUS/TAXI STATION, WET, PRINCE ALFRED, CAMPSDRIFT, MOSES MABHIDA (EDENDALE), MR7, MACHIBISA, NANTSHI, UNNAMED ROAD, HH6, HH5, V771, MACHIBISA, HADEBE, LEFT MOUNT PATRIDGE, RIGHT PATA, MACHIBISA, DAMBUZA.

THE OFF-LOADING OF PASSENGERS ALONG MR7 ONLY PERMITTED BETWEEN THE CALUZA ROAD AND MACHIBISA ROAD INTERSECTIONS (INBOUND ROUTE AND OUTBOUND ROUTE). ON THIS SECTION OF THE ROUTE THE LOADING OF PASSENGERS IS NOT PERMITTED.



LGKZNG43-2023-JAN

**REGION: ALL** 

Application Number: APP0149278 1)

3) Applicant: J NDUKU ID NO. 5907100539080

5)

Association: CALUZA TAXI ASSOCIATION

Existing Licence Holder: NOT APPLICABLE

4) Applicant Address:

Gazette Number: LGKZNG43-2023-JAN

Operating Licence Number: LGKZN0403000554

PIETERMARITZBURG

2)

8)

**Existing Licence Holder Address:** 6)

NOT APPLICABLE

Type of application: NEW OPERATING LICENCE 7)

Vehicle Type: MINIBUS TAXI 9)

ID NO. NOT APPLICABLE

1 X 9-16 (SEATED) + 0 (STANDING) 10)

Region: UMGUNGUNDLOVU 11)

12.1 22069B22069B00050846 - HAREWOOD / DAMBULA

INBOUND" ORIGIN: HAREWOOD TERMINUS (KPE0050) TO PROFESSOR NYEMBEZI (SYMONS CENTRE) TAXI TERMINAL (KPC0093) FROM: C19, C9, CALUZA, MR7, MOSES MABHIDA (EDENDALE), LANGALIBALELE (LONGMARKET STREET), BOSHOFF STREET.

OUTBOUND ORIGIN: PROFESSOR NYEMBEZI (SYMONS CENTRE) TAXI TERMINAL (KPC0093) TO HAREWOOD TERMINUS (KPE050). FROM: PIETERMARITZ STREET, PINE STREET, EDENDALE, MR7, CALUZA, C9, C19.

ALTERNATIVE ROUTINGS

INBOUND: C19, C9, CALUZA, MR7, MOSES MABHIDA (EDENDALE), LANGALIBALELE (LONGMARKET STREET), RETIEF STREET, CHURCH STREET.

FROM: C19, C9, CALUZA, MR7, MOSES MABHIDA (EDENDALE), LANGALIBALELE (LONGMARKET STREET), RETIEF STREET, PIETERMARITZ STREET, BOURKE STREET. CHURCH STREET.

FROM: C19, C9, CALUZA, MR7, MOSES MABHIDA (EDENDALE), LANGALIBALELE (LONGMARKET STREET), RETIEF STREET, PIETERMARITZ STREET, SYMONS, CHURCH STREET, BOSHOFF STREET

OUTBOUND

FROM: PIETERMARITZ STREET, WEST STREET BUS / TAXI STATION, WEST STREET, JABU NDLOVU STREET, MOSES MABHIDA (EDENDALE), MR7, CALUZA, C9, C19

FROM: PIETERMARITZ STREET, WEST STREET BUS / TAXI STATION, WEST STREET, BURGER STREET, MOSES MABHIDA (EDENDALE), MR7, CALUZA,

FROM: PIETERMARITZ STREET, WEST STREET BUS / TAXI STATION, WEST STREET, PRINCE ALFRED STREET, CAMPSDRIFT, MOSES MABHIDA (EDENDALE), MR7, CALUZA, C9, C19.

12.2 2100H32100H300050897 - CALUZA / KWA-RISHO

INBOUND ORIGIN: CALUZA RESERVOIR TERMINUS (KPE0043) TO PROFESSOR NYEMBEZI (SYMONS CENTRE) TAXI TERMINAL (KPC0093).

FROM: C1, CALUZA, MR7, MOSES MABHIDA (EDENDALE), LANGALIBALELE (LONGMARKET STREET), BOSHOFF STREET.

OUTBOUND ORIGIN: PROFESSOR NYEMBEZI (SYMONS CENTRE) TAXI TERMINAL (KPC0093) TO CALUZA RESERVOIR TERMINUS (KPE0043).

FROM: PIETERMARITZ STREET, PINE STREET, MOSES MABHIDA (EDENDALE), MR7, CALUZA, C1.

ALTERNATIVE ROUTINGS

INBOUND FROM: C1, CALUZA, MR7, MOSES MABHIDA (EDENDALE), LANGALIBALELE (LONGMARKET STREET), RETIEF STREET, CHURCH STREET.

FROM: C1, CALUZA, MR7, MOSES MABHIDA (EDENDALE), LANGALIBALELE (LONGMARKET STREET), RETIEF STREET, PIETERMARITZ STREET, BOURKE

FROM: C1, CALUZA, MR7, MOSES MABHIDA (EDENDALE), LANGALIBALELE (LONGMARKET STREET), RETIEF STREET, PIETERMARITZ STREET, SYMONS, CHURCH STREET, BOSHOFF STREET

FROM: PIETERMARITZ STREET, WEST STREET BUS / TAXI STATION, WEST STREET, JABU NDLOVU STREET, MOSES MABHIDA (EDENDALE), MR7, CALUZA, C1.

FROM: PIETERMARITZ STREET, WEST STREET BUS / TAXI STATION, WEST STREET, BURGER STREET, MOSES MABHIDA (EDENDALE), MR7, CALUZA, C1.

FROM: PIETERMARITZ STREET, WEST STREET BUS / TAXI STATION, WEST STREET, PRINCE ALFRED STREET, CAMPSDRIFT, MOSES MABHIDA (EDENDALE), MR7, CALUZA, C1.



**GAZETTE** LGKZNG43-2023-JAN

**REGION: ALL** 

12.3 2100H322069B00050847 - 2. MBANJWA.

INBOUND

ORIGIN: MBANJWA TERMINUS (KPE0045)
DESTINATION: PROFESSOR NYEMBEZI (SYMONS CENTRE) TAXI TERMINAL (KPC0093)

ROUTE: MBANJWA, CALUZA, MR7, MOSES MABHIDA (EDENDALE), LANGALIBALELE (LONGMARKET STREET), BOSHOFF STREET.

ORIGIN: PROFESSOR NYEMBEZI (SYMONS CENTRE) TAXI TERMINAL (KPC0093) MBANJWA TERMINUS (KPE0045). ROUTE: PIETERMARITZ STREET, PINE STREET, EDENDALE, MR7, CALUZA, MBANJWA.

ALTERNATIVE ROUTINGS.

INBOUND: MBANJWA, CALUZA, MR7, MOSES MABHIDA (EDENDALE), LANGALIBALELE (LONGMARKET STREET), RETIEF STREET, CHURCH STREET. MBANJWA, CALUZA, MR7, MOSES MABHIDA (EDENDALE), LANGILABELELE (LONGMARKET STREET), RETIEF STREET, PIETERMARITZ STREET, BOURKE STREET, CHURCH STREET.

MBANJWA, CALUZA, MR7, MOSES MABHIDA (EDENDALE), LANGALIBALELE (LONGMARKET STREET), RETIEF STREET, PIETERMARITZ STREET,

MBANJWA, CALUZA, MR7, MOSES MABHIDA (EDENDALE), LANGALIBALELE (LONGMARKET STREET), RETIEF STREET, PIETERMARITZ STREET,

SYMONS, CHURCH STREET, BOSHOFF STREET.

OUTBOUND: PIETERMARITZ STREET, WEST STREET BUS / TAXI STATION, WEST STREET, JABU NDLOVU STREET, MOSES MABHIDA (EDENDALE), MR7,

CALUZA, MBANJWA.
PIETERMARITZ STREET, WEST STREET BUS / TAXI STATION, WEST STREET, BURGER STREET, MOSES MABHIDA (EDENDALE), MR7, CALUZA,

MBANGWA.

PIETERMARITZ STREET, WEST STREET BUS / TAXI STATION, WEST STREET, PRINCE ALFRED STREET, CAMPSDRIFT, MOSES MABHIDA (EDENDALE), MR7, CALUZA, MBANJWA.

2)

4)



### GAZETTE

LGKZNG43-2023-JAN

**REGION: ALL** 

Gazette Number: LGKZNG43-2023-JAN

Application Number: APP0149279 1)

3) Applicant: TR NDLELA ID NO. 5406110361080

Association: GRANGE AND WESTGATE TAXI ASSOCIATION

O BOX 73556 IMBALI

**PIETERMARITZBURG** 

Applicant Address:

3201

**Existing Licence Holder:** NOT APPLICABLE **ID NO.** NOT APPLICABLE 5)

**Existing Licence Holder Address:** 6)

NOT APPLICABLE

Type of application: NEW OPERATING LICENCE 7)

Vehicle Type: MINIBUS TAXI 9)

Operating Licence Number: LGKZN0403000239 8)

1 X 9-16 (SEATED) + 0 (STANDING) 10)

Region: UMGUNGUNDLOVU 11)

12.1 22069M22068T00049291 - GRANGE / WESTGATE TO CITY TERMINAL - PMB

FROM GRANGE TERMINUS OFF WHITE AND TURNBULL ROAD INTO WHITE ROAD, RIGHT INTO JORDAN ROAD, RIGHT INTO CORBETT, LEFT INTO JEFFRIES ROAD, LEFT INTO WHITE ROAD, RIGHT INTO TRELAWNEY ROAD, LEFT INTO RICHMOND ROAD, INTO ALEXANDRA ROAD, LEFT INTO COLLEGE ROAD, INTO WEST STREET, RIGHT INTO LONGMARKET STREET, LEFT INTO RETIEF STREET, LEFT INTO CHURCH STREET, LEFT INTO OLD MARKET STREET TO CITY TERMINUS.

FROM CITY TERMINUS INTO CEMMERICIAL ROAD, RIGHT INTO LOOP STREET, LEFT INTO WEST STREET, INTO COLLEGE, RIGHT INTO ALEXANDRA ROAD, INTO RICHMOND ROAD, RIGHT INTO TRELAWNEY ROAD, RIGHT INTO WHITE ROAD TO GRANGE TERMINUS.

12.2 22069M22068T00049293 - GRANGE TERMINUS TO CITY TERMINUS (PMB) VIA CAMPS DRIFT

FROM GRANGE TERMINUS AT WHITE ROAD / TURNBULL ROAD, INTO WHITE ROAD, LEFT INTO HARTFORD ROAD, RIGHT INTO SLANGSPRUIT ROAD, INTO PENTRITCH ROAD, LEFT INTO CAMPS DRIFT ROAD, LEFT INTO BARNSLEY RETURN TO CAMPS DRIFT, RIGHT INTO EDENDALE ROAD, RIGHT INTO LONGMARKET STREET, LEFT TO RETIEF STREET, LEFT INTO PIETERMARITZ STREET, LEFT INTO BOSHOFF STREET, RIGHT INTO CHURCH STREET, LEFT INTO OLD MARKET ROAD TO CITY TERMINUS

FROM CITY TERMINUS INTO COMMERCIAL ROAD, RIGHT INTO LOOP STREET, LEFT INTO EDENDALE, LEFT INTO CAMPS DRIFT ROAD, RIGHT INTO BARNSLEY ROAD, RETURN TO CAMPS DRIFT ROAD, RIGHT INTO PENTRITCH ROAD INTO SLANGSPRUIT, LEFT INTO HARTFORD, RIGHT INTO WHITE ROAD TO TERMINUS AT WHITE / TURNBULL ROAD.

TO WHITE ROAD, LEFT INTO HARTFORD ROAD, RIGHT INTO SLANGSPRUIT ROAD, INTO PENTRITCH ROAD, LEFT INTO CAMPS DRIFT ROAD, LEFT INTO BARNSLEY RETURN TO CAMPS DRIFT, RIGHT INTO EDENDALE ROAD, RIGHT INTO LONGMARKET STREET, LEFT TO RITIEF STREET, LEFT INTO PIETERMARITZ STREET, LEFT INTO BOSHOFF STREET, RIGHT INTO CHURCH STREET, LEFT INTO OLD MARKET ROAD TO CITY TERMINUS.

FROM CITY TERMINUS INTO COMMERCIAL ROAD, RIGHT INTO LOOP STREET, LEFT INTO EDENDALE, LEFT INTO CAMPS DRIFT ROAD, RIGHT INTO BARNSLEY ROAD, RETURN TO CAMPS DRIFT ROAD, RIGHT INTO PENTRITCH ROAD INTO SLANGSPRUIT, LEFT INTO HARTFORD, RIGHT INTO WHITE ROAD TO TERMINUS AT WHITE / TURNBULL ROAD.

12.3 22068O22068T00049294 - NAPIERVILLE TO CITY TERMINUS PMB (VIA EDENDALE ROAD)

FROM TERMINUS AT NEW PRISON PMB INTO EUGENE MARAIS ROAD, LEFT INTO ROY CAMPBELL DR, LEFT INTO LANGENHOVEN ROAD, RIGHT INTO ARUM ROAD, RIGHT INTO ROY CAMPBELL DR, RIGHT INTO EUGENE MARAIS ROAD, RIGHT INTO SHERWOOD ROAD, RIGHT INTO DEVONSHIRE ROAD, LEFT INTO EDENDALE ROAD, RIGHT INTO LONGMARKET STREET, LEFT INTO RETIEF STREET, LEFT INTO CHURCH STREET, LEFT INTO OLD MARKET TO CITY TERMINUS

FROM CITY TERMINUS INTO COMMERCIAL ROAD. RIGHT INTO LOOP STREET, LEFT INTO EDENDALE ROAD. RIGHT INTO DEVONSHIRE, INTO EUGENE MARAIS TO TERMINUS AT NEW PRISON PMB.

22069M22069M00052173 - NAPIERVILLE TO CITY TERMINUS (VIA MAYOR'S WALK). 12.4

INBOUND ROUTE: FROM TERMINUS AT NEW PRISON PMB INTO EUGENE MARAIS ROAD, LEFT INTO ROY CAMPBELL DR, LEFT INTO LANGENHOVEN ROAD, RIGHT INTO ARUM ROAD LEFT INTO ROY CAMPBELL DR, LEFT INTO NEVILLE ROAD, RIGHT INTO NIENABER ROAD, LEFT INTO NEVILLE ROAD, LEFT INTO GARDENS ROAD, RIGHT INTO BEVERLEY ROAD, RIGHT INTO LAFFAN ROAD, LEFT INTO NEVILLE ROAD, RIGHT INTO MAYOR'S WALK, INTO BERG STREET, RIGHT INTO RETIEF STREET, RIGHT INTO PIETERMARITZ STREET, LEFT INTO BOSHOFF, RIGHT INTO CHURCH STREET, LEFT INTO MARKET TO CITY TERMINUS.

OUTBOUND ROUTE

FROM CITY TERMINUS INTO COMMERCIAL ROAD, RIGHT INTO LOOP STREET LEFT INTO EDENDALE ROAD, RIGHT INTO DEVONSHIRE ROAD, INTO EUGENE MARAIS ROAD TO TERMINUS AT NEW PRISON PMB.

12.5 22069M22069M00052174 - 5. SLANGSPRUIT TO CITY TERMINUS (PMB)

> INBOUND ROUTE:FROM SLANGSPRUIT TERMINUS AT MATHUNGA ROAD, INTO SLANGSPRUIT ROAD, INTO BAKEWELL ROAD, LEFT INTO TURNBULL ROAD, INTO WHITE ROAD, TO GRANGE SCHOOL, RETURN TO TURNBULL ROAD, RIGHT INTO BAKEWELL ROAD, RIGHT INTO SLANGSPRUIT ROAD, INTO PENTRICH ROAD LEFT INTO CAMPS DRIFT ROAD, RIGHT INTO EDENDALE, RIGHT INTO LONGMARKET STREET, LEFT INTO RETIEF STREET, LEFT INTO CHURCH STREET, LEFT INTO OLD MARKET ROAD TO CITY TERMINUS.

OUTBOUND ROUTE: FROM CITY TERMINUS INTO COMMERCIAL ROAD, RIGHT INTO LOOP STREET, LEFT INTO EDENDALE ROAD, LEFT INTO CAMPS DRIFT ROAD, RIGHT INTO PENTRICH ROAD, INTO SLANGSPRUIT ROAD, LEFT INTO BAKEWELL, INTO TURNBULL ROAD, INTO WHITE ROAD, TO GRANGE SCHOOL RETURN TO TURNBULL ROAD, INTO BAKEWELL INTO SLANGSPRUIT ROAD TO TERMINUS AT MATHUNGA ROAD.

12.6

INBOUND ROUTE: FROM SOUTHGATE SHOPPING CENTRE / RICHMOND ROAD, INTO ALEXANDRA ROAD, LEFT INTO COLLEGE ROAD, INTO WEST STREET, RIGHT INTO LONGMARKET STREET, LEFT AT RETIEF STREET, LEFT INTO CHURCH STREET, LEFT INTO OLD MARKET ROAD TO CITY TERMINUS.

OUTBOUND ROUTE: FROM CITY TERMINUS INTO COMMERCIAL ROAD, RIGHT INTO LOOP STREET LEFT INTO WEST STREET, INTO COLLEGE ROAD, RIGHT INTO ALEXANDRA ROAD, INTO RICHMOND ROAD TO CORNER MURRAY ROAD AND RETURN TO SOUTHGATE SHOPPING CENTRE / RICHMOND ROAD TERMINUS



LGKZNG43-2023-JAN

**REGION: ALL** 

#### 12.7 | 22068T22068T00136928 - 7. FRANCE/NANAZANE/MPUMELELO.

INBOUND: FROM GRANGE TERMINUS-OFF WHITE TURNBULL (KPR0160) TO CITY TERMINAL-TAXI SERVICE (KPC0003).
ROUTE: WHITE, TURNBULL, BAKEWELL, SIKHUMBUSO NGWENYA (SLANGSPRUIT), UNNAMED ROAD (NANAZANE AREA), CORBETT, JORDAAN,
UNNAMED (MPUMELELO AREA), ROUTE 9CREGGIE HADEBE(RICHMOND)FOXHILL, RETURN REGGIE HADEBE(RICHMOND), ALEXANDRA, COLLEGE,
WEST, LANGALIBALELE(LONGMARKET)RETIEF, PIETERMARITZ, BOSHOFF, CHURCH, OLD MARKET.

OUTBOUND: FROM:CITY TERMINAL-BUS TAXI SERVICE (KPC0003) TO GRANGE TERMINUS-OFF WHITE TURNBULL (KPR0160)
ROOUTE: CHIEF ALBERT LUTHULI(COMMERCIAL), JABU NDLOVU(LOOP), WEST, COLLEGE, ALEXANDRA, REGGIE HADEBE(RICHMOND), FOXHILL,
RETURN REGGIE HADEBE(RICHMOND), ROUTE9C, UNNAMED ROADS(FRANCE AREA) ROUTE9C ROUTE 7RETURN ROUTE 9C, UNNAMDE ROAD
(MPUMELELO AREA) SIKHUMBUZONGWENYA (SLANGSPRUIT, BAKEWELL, TURNBULL WHITE.

#### ALTERNATE ROUTINGS.

#### INBOUND:

A: WHITE, TURNBULL, BAKEWELL, SIKHUMBUZO NGWENYA(SIKHUMBUZO NGWENYA(SLANGSPRUIT), UNNAMED ROAD (NANAZANE AREA), CORBETT, JORDAAN, UNNAMED ROADS(MPUMELELO AREA, ROUTE 9C, ROUTE 7 RETURN ROUTE 9C, UNNAMED ROADS(FRANCE AREA), ROUTE 9C REGGIE HADEBE(RICHMOND)FOXHILL, RETURN REGGIE HADEBE(RICHMOND) ALEXANDRA, ALAN PATON (DURBAN), LANGALIBALELE(LONGMARKET) RETIEF, PIETERMARITZ, BOSHOFF, CHURCH, OLD MARKET.

#### OUTBOUND

A: CHIEF ALBERT LUTHULI(COMMERCIAL),ALAN PATON (DURBAN)ALEXANDRA, REGGIE HADEBE(RICHMOND), FOXHILL, RETURN REGGIE HADEBE (RICHMOND),ROUTE 9C,UNNAMED ROADS(FRANCE AREA) ROUTE 9C,ROUTE 7,RETURNROUTE 9C, UNNAMED ROADS(MPUMELELO AREA),SIKHUMBUZO NGWENYA(SLANGSPRUIT) BAKEWELL, TURNBULL, WHITE.

RESTRICTIONS

NONE.

SPECIAL CONDITIONS

NONE

DISPUTES AGAINST GRANGE &WESTGATE TAXI ASSOCIATION

NONE

2)

4)

6)



## GAZETTE

LGKZNG43-2023-JAN

**REGION: ALL** 

Gazette Number: LGKZNG43-2023-JAN

Application Number: APP0149281 1)

3) Applicant: TR NDLELA ID NO. 5406110361080

Association: GRANGE AND WESTGATE TAXI ASSOCIATION

**Existing Licence Holder:** NOT APPLICABLE **ID NO.** NOT APPLICABLE 5)

Type of application: NEW OPERATING LICENCE 7)

Vehicle Type: MINIBUS 9)

11)

Region: UMGUNGUNDLOVU

Operating Licence Number: LGKZN0403000345 8)

**Existing Licence Holder Address:** 

1 X 14 (SEATED) + 0 (STANDING) 10)

Applicant Address:

PIETERMARITZBURG KWAZULU-NATAL

O BOX 73556

NOT APPLICABLE

IMBALI

3201

12.1 22069M22068T00049291 - GRANGE / WESTGATE TO CITY TERMINAL - PMB

FROM GRANGE TERMINUS OFF WHITE AND TURNBULL ROAD INTO WHITE ROAD, RIGHT INTO JORDAN ROAD, RIGHT INTO CORBETT, LEFT INTO JEFFRIES ROAD, LEFT INTO WHITE ROAD, RIGHT INTO TRELAWNEY ROAD, LEFT INTO RICHMOND ROAD, INTO ALEXANDRA ROAD, LEFT INTO COLLEGE ROAD, INTO WEST STREET, RIGHT INTO LONGMARKET STREET, LEFT INTO RETIEF STREET, LEFT INTO CHURCH STREET, LEFT INTO OLD MARKET STREET TO CITY TERMINUS.

FROM CITY TERMINUS INTO CEMMERICIAL ROAD, RIGHT INTO LOOP STREET, LEFT INTO WEST STREET, INTO COLLEGE, RIGHT INTO ALEXANDRA ROAD, INTO RICHMOND ROAD, RIGHT INTO TRELAWNEY ROAD, RIGHT INTO WHITE ROAD TO GRANGE TERMINUS.

12.2 22069M22068T00049293 - GRANGE TERMINUS TO CITY TERMINUS (PMB) VIA CAMPS DRIFT

FROM GRANGE TERMINUS AT WHITE ROAD / TURNBULL ROAD, INTO WHITE ROAD, LEFT INTO HARTFORD ROAD, RIGHT INTO SLANGSPRUIT ROAD, INTO PENTRITCH ROAD, LEFT INTO CAMPS DRIFT ROAD, LEFT INTO BARNSLEY RETURN TO CAMPS DRIFT, RIGHT INTO EDENDALE ROAD, RIGHT INTO LONGMARKET STREET, LEFT TO RETIEF STREET, LEFT INTO PIETERMARITZ STREET, LEFT INTO BOSHOFF STREET, RIGHT INTO CHURCH STREET, LEFT INTO OLD MARKET ROAD TO CITY TERMINUS

FROM CITY TERMINUS INTO COMMERCIAL ROAD, RIGHT INTO LOOP STREET, LEFT INTO EDENDALE, LEFT INTO CAMPS DRIFT ROAD, RIGHT INTO BARNSLEY ROAD, RETURN TO CAMPS DRIFT ROAD, RIGHT INTO PENTRITCH ROAD INTO SLANGSPRUIT, LEFT INTO HARTFORD, RIGHT INTO WHITE ROAD TO TERMINUS AT WHITE / TURNBULL ROAD.

TO WHITE ROAD, LEFT INTO HARTFORD ROAD, RIGHT INTO SLANGSPRUIT ROAD, INTO PENTRITCH ROAD, LEFT INTO CAMPS DRIFT ROAD, LEFT INTO BARNSLEY RETURN TO CAMPS DRIFT, RIGHT INTO EDENDALE ROAD, RIGHT INTO LONGMARKET STREET, LEFT TO RITIEF STREET, LEFT INTO PIETERMARITZ STREET, LEFT INTO BOSHOFF STREET, RIGHT INTO CHURCH STREET, LEFT INTO OLD MARKET ROAD TO CITY TERMINUS.

FROM CITY TERMINUS INTO COMMERCIAL ROAD, RIGHT INTO LOOP STREET, LEFT INTO EDENDALE, LEFT INTO CAMPS DRIFT ROAD, RIGHT INTO BARNSLEY ROAD, RETURN TO CAMPS DRIFT ROAD, RIGHT INTO PENTRITCH ROAD INTO SLANGSPRUIT, LEFT INTO HARTFORD, RIGHT INTO WHITE ROAD TO TERMINUS AT WHITE / TURNBULL ROAD.

12.3 22068O22068T00049294 - NAPIERVILLE TO CITY TERMINUS PMB (VIA EDENDALE ROAD)

FROM TERMINUS AT NEW PRISON PMB INTO EUGENE MARAIS ROAD, LEFT INTO ROY CAMPBELL DR, LEFT INTO LANGENHOVEN ROAD, RIGHT INTO ARUM ROAD, RIGHT INTO ROY CAMPBELL DR, RIGHT INTO EUGENE MARAIS ROAD, RIGHT INTO SHERWOOD ROAD, RIGHT INTO DEVONSHIRE ROAD, LEFT INTO EDENDALE ROAD, RIGHT INTO LONGMARKET STREET, LEFT INTO RETIEF STREET, LEFT INTO CHURCH STREET, LEFT INTO OLD MARKET TO CITY TERMINUS

FROM CITY TERMINUS INTO COMMERCIAL ROAD. RIGHT INTO LOOP STREET, LEFT INTO EDENDALE ROAD. RIGHT INTO DEVONSHIRE, INTO EUGENE MARAIS TO TERMINUS AT NEW PRISON PMB.

22069M22069M00052173 - NAPIERVILLE TO CITY TERMINUS (VIA MAYOR'S WALK). 12.4

INBOUND ROUTE: FROM TERMINUS AT NEW PRISON PMB INTO EUGENE MARAIS ROAD, LEFT INTO ROY CAMPBELL DR, LEFT INTO LANGENHOVEN ROAD, RIGHT INTO ARUM ROAD LEFT INTO ROY CAMPBELL DR, LEFT INTO NEVILLE ROAD, RIGHT INTO NIENABER ROAD, LEFT INTO NEVILLE ROAD, LEFT INTO GARDENS ROAD, RIGHT INTO BEVERLEY ROAD, RIGHT INTO LAFFAN ROAD, LEFT INTO NEVILLE ROAD, RIGHT INTO MAYOR'S WALK, INTO BERG STREET, RIGHT INTO RETIEF STREET, RIGHT INTO PIETERMARITZ STREET, LEFT INTO BOSHOFF, RIGHT INTO CHURCH STREET, LEFT INTO MARKET TO CITY TERMINUS.

OUTBOUND ROUTE

FROM CITY TERMINUS INTO COMMERCIAL ROAD, RIGHT INTO LOOP STREET LEFT INTO EDENDALE ROAD, RIGHT INTO DEVONSHIRE ROAD, INTO EUGENE MARAIS ROAD TO TERMINUS AT NEW PRISON PMB.

12.5 22069M22069M00052174 - 5. SLANGSPRUIT TO CITY TERMINUS (PMB)

> INBOUND ROUTE:FROM SLANGSPRUIT TERMINUS AT MATHUNGA ROAD, INTO SLANGSPRUIT ROAD, INTO BAKEWELL ROAD, LEFT INTO TURNBULL ROAD, INTO WHITE ROAD, TO GRANGE SCHOOL, RETURN TO TURNBULL ROAD, RIGHT INTO BAKEWELL ROAD, RIGHT INTO SLANGSPRUIT ROAD, INTO PENTRICH ROAD LEFT INTO CAMPS DRIFT ROAD, RIGHT INTO EDENDALE, RIGHT INTO LONGMARKET STREET, LEFT INTO RETIEF STREET, LEFT INTO CHURCH STREET, LEFT INTO OLD MARKET ROAD TO CITY TERMINUS.

OUTBOUND ROUTE: FROM CITY TERMINUS INTO COMMERCIAL ROAD, RIGHT INTO LOOP STREET, LEFT INTO EDENDALE ROAD, LEFT INTO CAMPS DRIFT ROAD, RIGHT INTO PENTRICH ROAD, INTO SLANGSPRUIT ROAD, LEFT INTO BAKEWELL, INTO TURNBULL ROAD, INTO WHITE ROAD, TO GRANGE SCHOOL RETURN TO TURNBULL ROAD, INTO BAKEWELL INTO SLANGSPRUIT ROAD TO TERMINUS AT MATHUNGA ROAD.

12.6

INBOUND ROUTE: FROM SOUTHGATE SHOPPING CENTRE / RICHMOND ROAD, INTO ALEXANDRA ROAD, LEFT INTO COLLEGE ROAD, INTO WEST STREET, RIGHT INTO LONGMARKET STREET, LEFT AT RETIEF STREET, LEFT INTO CHURCH STREET, LEFT INTO OLD MARKET ROAD TO CITY TERMINUS.

OUTBOUND ROUTE: FROM CITY TERMINUS INTO COMMERCIAL ROAD, RIGHT INTO LOOP STREET LEFT INTO WEST STREET, INTO COLLEGE ROAD, RIGHT INTO ALEXANDRA ROAD, INTO RICHMOND ROAD TO CORNER MURRAY ROAD AND RETURN TO SOUTHGATE SHOPPING CENTRE / RICHMOND ROAD TERMINUS



LGKZNG43-2023-JAN

**REGION: ALL** 

#### 12.7 22068T22068T00136928 - 7. FRANCE/NANAZANE/MPUMELELO.

INBOUND: FROM GRANGE TERMINUS-OFF WHITE TURNBULL (KPR0160) TO CITY TERMINAL-TAXI SERVICE (KPC0003).
ROUTE: WHITE, TURNBULL, BAKEWELL, SIKHUMBUSO NGWENYA (SLANGSPRUIT), UNNAMED ROAD (NANAZANE AREA), CORBETT, JORDAAN,
UNNAMED (MPUMELELO AREA), ROUTE 9CREGGIE HADEBE(RICHMOND)FOXHILL, RETURN REGGIE HADEBE(RICHMOND), ALEXANDRA, COLLEGE,
WEST, LANGALIBALELE(LONGMARKET)RETIEF, PIETERMARITZ, BOSHOFF, CHURCH, OLD MARKET.

OUTBOUND: FROM:CITY TERMINAL-BUS TAXI SERVICE (KPC0003) TO GRANGE TERMINUS-OFF WHITE TURNBULL (KPR0160)
ROOUTE: CHIEF ALBERT LUTHULI(COMMERCIAL), JABU NDLOVU(LOOP), WEST, COLLEGE, ALEXANDRA, REGGIE HADEBE(RICHMOND), FOXHILL,
RETURN REGGIE HADEBE(RICHMOND), ROUTE9C, UNNAMED ROADS(FRANCE AREA) ROUTE9C ROUTE 7RETURN ROUTE 9C, UNNAMDE ROAD
(MPUMELELO AREA) SIKHUMBUZONGWENYA (SLANGSPRUIT, BAKEWELL, TURNBULL WHITE.

#### ALTERNATE ROUTINGS.

#### INBOUND:

A: WHITE, TURNBULL, BAKEWELL, SIKHUMBUZO NGWENYA(SIKHUMBUZO NGWENYA(SLANGSPRUIT),UNNAMED ROAD (NANAZANE AREA),CORBETT, JORDAAN, UNNAMED ROADS(MPUMELELO AREA, ROUTE 9C,ROUTE 7 RETURN ROUTE 9C,UNNAMED ROADS(FRANCE AREA),ROUTE 9C REGGIE HADEBE(RICHMOND)FOXHILL, RETURN REGGIE HADEBE(RICHMOND) ALEXANDRA, ALAN PATON (DURBAN),LANGALIBALELE(LONGMARKET) RETIEF, PIETERMARITZ, BOSHOFF, CHURCH, OLD MARKET.

A: CHIEF ALBERT LUTHULI(COMMERCIAL),ALAN PATON (DURBAN)ALEXANDRA, REGGIE HADEBE(RICHMOND), FOXHILL, RETURN REGGIE HADEBE (RICHMOND),ROUTE 9C,UNNAMED ROADS(FRANCE AREA) ROUTE 9C,ROUTE 7,RETURNROUTE 9C, UNNAMED ROADS(MPUMELELO AREA),SIKHUMBUZO NGWENYA(SLANGSPRUIT) BAKEWELL, TURNBULL, WHITE.

RESTRICTIONS

NONE.

SPECIAL CONDITIONS

DISPUTES AGAINST GRANGE &WESTGATE TAXI ASSOCIATION



LGKZNG43-2023-JAN

**REGION: ALL** 

Application Number: APP0149284 Gazette Number: LGKZNG43-2023-JAN 1) 2) 3) Applicant: MM MLAMBO 4) Applicant Address: ID NO. 6906135521088

Association: ZAMUKUKHANYA TAXI OWNERS ASSOCIATION O BOX 1129 PORT SHEPSTONE **Existing Licence Holder Address:** NOT APPLICABLE Existing Licence Holder: NOT APPLICABLE 5) 6) **ID NO.** NOT APPLICABLE Type of application: NEW OPERATING LICENCE 7) 8) **Operating Licence Number: NOTAVAILABLE** Vehicle Type: MINIBUS 1 X 15 (SEATED) + 0 (STANDING) 9) 10) Region: UGU-OGWINI 11) 12.1 22067A22067A00051981 - PORT SHEPSTONE TO MBOTSHE FROM PORT SHEPSTONE APPROVED TAXI RANK INTO RYDER STREET TURN RIGHT INTO PORT SHEPSTONE OLD MAIN ROAD CR 107 AND PROCEED TO MBOTSHE AREA. OFF LOAD AND RETURN ALONG FORWARD ROUTE IN REVERSE. 12.2 22067A22067A00051983 - PORT SHEPSTONE TO MGANKA FROM PORT SHEPSTONE APPROVED TAXI RANK INTO RYDER STREET TURN RIGHT INTO PORT SHEPSTONE OLD MAIN ROAD CR 107 PROCEED ALONG R107 AND PASS BHOBHOYI TURN LEFT INTO D1014 AND PROCEED TO MGANKA. OFF LOAD, LOAD AND RETURN ALONG FORWARD ROUTE IN REVERSE.

12.3 KZPRERC2717062 - MURCHISON (REHOBOTH) TO PORT SHEPSTONE

FROM MURCHISON TAXI RANK TURN RIGHT INTO MAIN HARDING ROAD AND TURN RIGHT INTO D412 ESPERANZER DRIVE PICK AND DROP TO REHOBOTH AND RETURN BACK INTO MAIN HARDING ROAD PROCEED TO MARBURG AND TURN LEFT INTO NELSON MANDELA DRIVE PICK AND DROP ALONG THE WAY TURN RIGHT INTO RYDER STREET ROCEED AND TURN PROCEED TO PASS MARBURG AND TURN LEFT INTO NELSON MANDELA DRIVE PICK AND DROP ALONG THE WAY TURN RIGHT INTO RYDER STREET ANOTHER RIGHT INTO DENNIS SHEPSTONE ROAD AND LEFT INTO CORNER STREET PROCEED AND TURN RIGHT INTO BAZLEY CROSS R102 AND TURN LEFT INTO SINCLAIR ROAD PICK AND DROP INTO ORIBI PLAZA THEN PROCEED INTO AIKEN STREET TURN LEFT ON NELSON MANDELA DRIVE THEN RIGHT INTO RYDER STREET PROCEED INTO AIKEN STREET TURN LEFT ON NELSON MANDELA DRIVE THEN RIGHT INTO RYDER STREET PROCEED INTO PORT SHEPSTONE TAXI RANK AND RETURN BACK USING THE SAME ROUTES AS DESCRIBED.

12.4 KZPRERC2717111 - MURCHISON (ORIBI FLATS) TO PORT SHEPSTONE

FROM MURCHISON TAXI RANK TURN LEFT INTO MAIN HARDING ROAD AND TURN LEFT INTO P262 ORIBI FLATS PICK AND DROP PROCEED TO IDWALA MILLS AND RETURN AND TURN LEFT INTO MAIN HARDING ROAD PROCEED TO MARBURG TURN LEFT TO NELSON MANDELA DRIVE.

12.5 KZPRERC2717160 - MURCHISON (MADAKANE) TO PORT SHEPSTONE

FROM MURCHISON TAXI RANK TURN RIGHT INTO MAIN HARDING ROAD THEN LEFT INTO D1098 INTO MADAKANE AREA PICK AND DROP ALONG THE WAY AND RETURN BACK INTO HARDING MAIN ROAD TURN RIGHT PROCEED INTO MARBURG PICK AND DROP. TURN LEFT INTO NELSON MANDELA DRIVE PICK AND DROP ALONG THE WAY TURN RIGHT INTO RYDER STREET ANOTHER RIGHT INTO DENNIS SHEPSTONE ROAD LEFT INTO CORNER STREET PROCEED AND TURN RIGHT INTO BAZLEY CROSS R102 AND TURN LEFT INTO SINCLAIR ROAD PICK AND DROP INTO ORIBI PLAZA THEN PROCEED INTO AIKEN STREET TURN LEFT ON NELSON MANDELA DRIVE THEN RIGHT IN RYDER STREET PROCEED INTO PORT SHEPSTONE TAXI RANK AND RETURN BACK USING THE SAME ROUTES AS DESCRIBED.

12.6 KZPRERC2717209 - MURCHISON (JESUS) TO PORT SHEPSTONE

FROM MURCHISON TAXI RANK TURN LEFT INTO MAIN HARDING ROAD AND TURN LEFT INTO KWANGWABE PROCEEDING INTO JESUS LOCATION PICK AND DROP INTO SASTI ROAD AND TURN LEFT INTO DAIRY ROAD CROSS P464 INTO PROTEA ROAD THEN TURN LEFT INTO NELSON MANDELA DRIVE PICK AND DROP ALONG THE WAY TURN RIGHT INTO RYDER STREET ANOTHER RIGHT INTO DENNIS SHEPSTONE ROAD AND LEFT INTO CORNER STREET PROCEED AND TURN RIGHT INTO BAZLEY CROSS R102 AND TURN LEFT INTO SINCLAIR ROAD PICK AND DROP INTO ORIBI PLAZA THEN PROCEED INTO AIKEN STREET TURN LEFT ON NELSON MANDELA DRIVE THEN RIGHT INTO RYDER STREET PROCEED INTO PORT SHEPSTONE TAXI RANK AND RETURN BACK USING THE SAME ROUTES AS DESCRIBED.

12.7 KZPRERC2717258 - MURCHISON TO (MBOTSHA) TO PORT SHEPSTONE (ALTERNATIVE)

FROM MURCHISON TAXI RANK TURN LEFT INTO MAIN HARDING ROAD AND TURN RIGHT INTO D1014 PICK AND DROP PROCEED INTO MBOTSHA PASSING MGANKA AND TURN BACK INTO MAIN HARDING ROAD PROCEED INTO MARBURG TURN LEFT INTO NELSON MANDELA DRIVE AND PICK AND DROP ALONG THE WAY TURN RIGHT INTO BYDER STREET ANOTHER RIGHT INTO DENNIS SHEPSTONE ROAD AND LEFT INTO CORNER STREET PROCEED AND TURN RIGHT INTO BAZLEY CROSS R102 AND TURN LEFT INTO SINCLAIR ROAD PICK AND DROP INTO ORIBI PLAZA THEN PROCEED INTO AIKEN STREET TURN LEFT ON NELSON MANDELA DRIVE THEN RIGHT INTO RYDER STREET PROCEED INTO PORT SHEPSTONE TAXI RANK AND RETURN BACK USING THE SAME ROUTES AS DESCRIBED.

12.8 KZPRERC2717307 - MURCHISON TO IZINGOLWENI

MURCHISON TAXI RANK TURN RIGHT INTO MAIN HARDING ROAD AND PROCEED ALONG MAIN HARDING ROAD DROP ALONG THE WAY TURN LEFT INTO IZINGOLWENI AND RIGHT P284 IZINGOLWENI TAXI RANK. RETURN BACK WITH NO PASSENGER USING THE SAME ROUTES AS DESCRIBED.

12.9 KZPRERC2717356 - MURCHISON TO PORT SHEPSTONE

FROM MURCHISON TAXI RANK TURN LEFT INTO MAIN HARDING ROAD PICK AND DROP MAVESHE, CROSS ROADS, NKONKA, KWASTHOLE, KING, MASHEMBENI, GANYAZA, NDUNENI, NOBAMBA, JOJI, ABC, NGWABE, NYENYEZI, MERLEWOOD, MARBURG PROCEED ALONG TURN LEFT INTO NELSON MANDELA DRIVE PICK AND DROP ALONG THE WAY TURN RIGHT INTO RYDER STREET ANOTHER RIGHT INTO DENNIS SHEPSTONE ROAD AND LEFT INTO CORNER STREET PROCEED AND TURN RIGHT INTO BAZLEY CROSS R102 AND TURN LEFT INTO SINCLAIR ROAD PICK AND DROP INTO ORIBI PLAZA THEN PROCEED INTO AIKEN STREET TURN LEFT ON NELSON MANDELA DRIVE THEN RIGHT INTO RYDER STREET PORT SHEPSTONE TAXI RANK AND RETURN BACK USING THE SAME ROUTES AS DESCRIBED WITH PASSENGERS.

12.10 KZPRERC2717405 - MURCHISON (ILLOVO MILLS) TO PORT SHEPSTONE

FROM MURCHISON TAXI RANK LEFT INTO MAIN HARDING ROAD PROCEED INTO MARBURG PICK AND DROP TURN LEFT INTO LEFT INTO P464
PROCEED INTO ILLOVO MILLS AND TURN LEFT INTO PELICAN ROAD AND TURN RIGHT INTO ALBERSVILLE ROAD AND LEFT INTO MEMORIAL ROAD
PROCEED INTO REYNOLDS STREET AND TURN RIGHT INTO NELSON MANDELA DRIVE PICK AND DROP ALONG THE WAY TURN RIGHT INTO RYDER
STREET ANOTHER RIGHT INTO DENNIS SHEPSTONE ROAD AND LEFT INTO CORNER STREET PROCEED AND TURN RIGHT INTO BAZLEY CROSS R102
AND TURN LEFT INTO SINCLAIR ROAD PICK AND DROP INTO ORIBI PLAZA THEN PROCEED INTO AIKEN STREET TURN LEFT INTO -NELSON MANDELA
DRIVE THEN RIGHT INTO RYDER STREET PROCEED INTO PORT SHEPSTONE TAXI RANK AND RETURN BACK USING THE SAME ROUTES AS
DESCRIBED.



GAZETTE LGKZNG43-2023-JAN

**REGION: ALL** 

| 12.11 | KZPRERC2717454 - MURCHISON (MKHOLOMBE) TO PORT SHEPSTONE

FROM MURCHISON TAXI RANK TURN LEFT INTO MAIN HARDING ROAD AND TURN LEFT INTO MKHOLOMBE RETURN BACK INTO CROSS MAIN HARDING ROAD INTO PALM ROAD (MERLEWOOD) AND TURN RIGHT (UNKNOWN ROAD) BACK INTO MAIN HARDING ROAD PROCEED TO PASS MARBURG AND TURN LEFT INTO NELSON MANDELA DRIVE PICK AND DROP ALONG THE WAY TURN RIGHT INTO RYDER STREET ANOTHER RIGHT INTO DENNIS SHEPSTONE ROAD AND LEFT INTO CORNER STREET PROCEED AND TURN RIGHT INTO BAZLEY CROSS R102 AND TURN LEFT INTO SINCLAIR ROAD PICK AND DROP INTO ORIBI PLAZA THEN PROCEED INTO AIKEN STREET TURN LEFT ON NELSON MANDELA DRIVE THEN RIGHT INTO RYDER STREET PROCEED INTO AIKEN STREET TURN LEFT ON NELSON MANDELA DRIVE THEN RIGHT INTO RYDER STREET PROCEED INTO PORT SHEPSTONE TAXI RANK AND RETURN BACK USING THE SAME ROUTES AS DESCRIBED.



LGKZNG43-2023-JAN

**REGION: ALL** 

Application Number: APP0149285 1)

3) Applicant: MH MAVUNDLA ID NO. 8406155978084

Association: ZAMUKUKHANYA TAXI OWNERS ASSOCIATION

Existing Licence Holder: NOT APPLICABLE 5)

**ID NO.** NOT APPLICABLE

Gazette Number: LGKZNG43-2023-JAN 2)

4) Applicant Address: O BOX 23013 PORT SHEPSTONE

**Existing Licence Holder Address:** NOT APPLICABLE 6)

Type of application: NEW OPERATING LICENCE 7)

Vehicle Type: MINIBUS 9) Region: UGU-OGWINI

11)

8) **Operating Licence Number: NOTAVAILABLE** 

1 X 15 (SEATED) + 0 (STANDING) 10)

12.1 22067A22067A00051981 - PORT SHEPSTONE TO MBOTSHE

> FROM PORT SHEPSTONE APPROVED TAXI RANK INTO RYDER STREET TURN RIGHT INTO PORT SHEPSTONE OLD MAIN ROAD CR 107 AND PROCEED TO MBOTSHE AREA. OFF LOAD AND RETURN ALONG FORWARD ROUTE IN REVERSE.

12.2 22067A22067A00051983 - PORT SHEPSTONE TO MGANKA

FROM PORT SHEPSTONE APPROVED TAXI RANK INTO RYDER STREET TURN RIGHT INTO PORT SHEPSTONE OLD MAIN ROAD CR 107 PROCEED ALONG R107 AND PASS BHOBHOYI TURN LEFT INTO D1014 AND PROCEED TO MGANKA. OFF LOAD, LOAD AND RETURN ALONG FORWARD ROUTE IN REVERSE.

12.3 KZPRERC2717062 - MURCHISON (REHOBOTH) TO PORT SHEPSTONE

> FROM MURCHISON TAXI RANK TURN RIGHT INTO MAIN HARDING ROAD AND TURN RIGHT INTO D412 ESPERANZER DRIVE PICK AND DROP TO REHOBOTH AND RETURN BACK INTO MAIN HARDING ROAD PROCEED TO MARBURG AND TURN LEFT INTO NELSON MANDELA DRIVE PICK AND DROP ALONG THE WAY TURN RIGHT INTO RYDER STREET ANOTHER RIGHT INTO DENNIS SHEPSTONE ROAD AND LEFT INTO CORNER STREET PROCEED AND TURN PROCEED TO PASS MARBURG AND TURN LEFT INTO NELSON MANDELA DRIVE PICK AND DROP ALONG THE WAY TURN RIGHT INTO RYDER STREET ANOTHER RIGHT INTO DENNIS SHEPSTONE ROAD AND LEFT INTO CORNER STREET PROCEED AND TURN RIGHT INTO BAZLEY CROSS R102 AND TURN LEFT INTO SINCLAIR ROAD PICK AND DROP INTO ORIBI PLAZA THEN PROCEED INTO AIKEN STREET TURN LEFT ON NELSON MANDELA DRIVE THEN RIGHT INTO RYDER STREET PROCEED INTO PORT SHEPSTONE TAXI RANK AND RETURN BACK USING THE SAME ROUTES AS

12.4 KZPREBC2717111 - MURCHISON (OBIBLELATS) TO PORT SHEPSTONE

FROM MURCHISON TAXI RANK TURN LEFT INTO MAIN HARDING ROAD AND TURN LEFT INTO P262 ORIBI FLATS PICK AND DROP PROCEED TO IDWALA MILLS AND RETURN AND TURN LEFT INTO MAIN HARDING ROAD PROCEED TO MARBURG TURN LEFT TO NELSON MANDELA DRIVE.

12.5 KZPRERC2717160 - MURCHISON (MADAKANE) TO PORT SHEPSTONE

> FROM MURCHISON TAXI RANK TURN RIGHT INTO MAIN HARDING ROAD THEN LEFT INTO D1098 INTO MADAKANE AREA PICK AND DROP ALONG THE IFHOM MURICHISON 1 AXI HAMK 1 UHR HIGHT INTO MAIN HARDING HOAD THEN LEFT INTO D1098 INTO MADAKANE AREA PICK AND DROP ALONG THE WAY AND RETURN BACK INTO HARDING MAIN ROAD TURN RIGHT PROCED INTO MARBURG PICK AND DROP, TURN LEFT INTO NELSON MANDELA DRIVE PICK AND DROP ALONG THE WAY TURN RIGHT INTO RYDER STREET ANOTHER RIGHT INTO DENNIS SHEPSTONE ROAD LEFT INTO CORNER STREET PROCEED AND TURN RIGHT INTO BAZLEY CROSS R102 AND TURN LEFT INTO SINCLAIR ROAD PICK AND DROP INTO ORIBI PLAZA THEN PROCEED INTO AIKEN STREET TURN LEFT ON NELSON MANDELA DRIVE THEN RIGHT IN RYDER STREET PROCEED INTO PORT SHEPSTONE TAXI RANK AND RETURN BACK USING THE SAME ROUTES AS DESCRIBED.

12.6 KZPRERC2717209 - MURCHISON (JESUS) TO PORT SHEPSTONE

> FROM MURCHISON TAXI RANK TURN LEFT INTO MAIN HARDING ROAD AND TURN LEFT INTO KWANGWARE PROCEEDING INTO JESUS LOCATION PICK FROM MURCHISON 1AXI HARK TORN LEFT INTO MAIN HARDING HOAD AND TORN LEFT INTO KWANGWABE PROCEEDING INTO JESUS LOCATION PIOL AND DROP INTO SASTI ROAD AND TURN LEFT INTO MAILSON MANDELA DRIVE PICK AND DROP ALONG THE WAY TURN RIGHT INTO RYDER STREET ANOTHER RIGHT INTO DENNIS SHEPSTONE ROAD AND LEFT INTO CORNER STREET PROCEED AND TURN RIGHT INTO BAZLEY CROSS R102 AND TURN LEFT INTO SINCLAIR ROAD PICK AND DROP INTO ORIBI PLAZA THEN PROCEED INTO AIKEN STREET TURN LEFT ON NELSON MANDELA DRIVE THEN RIGHT INTO RYDER STREET PROCEED INTO PORT SHEPSTONE TAXI RANK AND RETURN BACK USING THE SAME ROUTES AS DESCRIBED.

12.7 KZPRERC2717258 - MURCHISON TO (MBOTSHA) TO PORT SHEPSTONE (ALTERNATIVE)

FROM MURCHISON TAXI RANK TURN LEFT INTO MAIN HARDING ROAD AND TURN RIGHT INTO D1014 PICK AND DROP PROCEED INTO MBOTSHA PASSING MGANKA AND TURN BACK INTO MAIN HARDING ROAD PROCEED INTO MARBURG TURN LEFT INTO NELSON MANDELA DRIVE AND PICK AND DROP ALONG THE WAY TURN RIGHT INTO RYDER STREET ANOTHER RIGHT INTO DENNIS SHEPSTONE ROAD AND LEFT INTO CORNER STREET PROCEED AND TURN RIGHT INTO BAZLEY CROSS R102 AND TURN LEFT INTO SINCLAIR ROAD PICK AND DROP INTO ORIBI PLAZA THEN PROCEED INTO AIKEN STREET TURN LEFT ON NELSON MANDELA DRIVE THEN RIGHT INTO RYDER STREET PROCEED INTO PORT SHEPSTONE TAXI RANK AND RETURN BACK USING THE SAME ROUTES AS DESCRIBED.

12.8 KZPRERC2717307 - MURCHISON TO IZINGOLWENI

MURCHISON TAXI RANK TURN RIGHT INTO MAIN HARDING ROAD AND PROCEED ALONG MAIN HARDING ROAD DROP ALONG THE WAY TURN LEFT INTO IZINGOLWENI AND RIGHT P284 IZINGOLWENI TAXI RANK. RETURN BACK WITH NO PASSENGER USING THE SAME ROUTES AS DESCRIBED.

KZPRERC2717356 - MURCHISON TO PORT SHEPSTONE 12.9

> FROM MURCHISON TAXI RANK TURN LEFT INTO MAIN HARDING ROAD PICK AND DROP MAVESHE. CROSS ROADS, NKONKA, KWASTHOLE, KING FHOM MURCHISON TAXI HANK TURN LEFT INTO MAIN HARDING HOAD PICK AND DROP MAYESHE, CHOSS HOADS, NKONKA, KWASTHOLE, KING, MASHEMBENI, GANYAZA, NDUNENI, NOBAMBA, JOJI, ABC, NGWABE, NYENYEZI, MERLEWOOD, MARBURG PROCEED ALONG TURN LEFT INTO NELSON MANDELA DRIVE PICK AND DROP ALONG THE WAY TURN RIGHT INTO RYDER STREET ANOTHER RIGHT INTO DENNIS SHEPSTONE ROAD AND LEFT INTO CORNER STREET PROCEED AND TURN RIGHT INTO BAZLEY CROSS R102 AND TURN LEFT INTO SINCLAIR ROAD PICK AND DROP INTO ORIBI PLAZA THEN PROCEED INTO AIKEN STREET TURN LEFT ON NELSON MANDELA DRIVE THEN RIGHT INTO RYDER STREET PORT SHEPSTONE TAXI RANK AND RETURN BACK USING THE SAME ROUTES AS DESCRIBED WITH PASSENGERS

KZPRERC2717405 - MURCHISON (ILLOVO MILLS) TO PORT SHEPSTONE

FROM MURCHISON TAXI RANK LEFT INTO MAIN HARDING ROAD PROCEED INTO MARBURG PICK AND DROP TURN LEFT INTO LEFT INTO P464
PROCEED INTO ILLOVO MILLS AND TURN LEFT INTO PELICAN ROAD AND TURN RIGHT INTO ALBERSVILLE ROAD AND LEFT INTO MEMORIAL ROAD
PROCEED INTO REYNOLDS STREET AND TURN RIGHT INTO NELSON MANDELA DRIVE PICK AND DROP ALONG THE WAY TURN RIGHT INTO RYDER
STREET ANOTHER RIGHT INTO DENNIS SHEPSTONE ROAD AND LEFT INTO CORNER STREET PROCEED AND TURN RIGHT INTO BAZLEY CROSS R102
AND TURN LEFT INTO SINCLAIR ROAD PICK AND DROP INTO ORIBI PLAZA THEN PROCEED INTO AIKEN STREET TURN LEFT INTO -NELSON MANDELA
DRIVE THEN RIGHT INTO RYDER STREET PROCEED INTO PORT SHEPSTONE TAXI RANK AND RETURN BACK USING THE SAME ROUTES AS DESCRIBED.



GAZETTE LGKZNG43-2023-JAN

**REGION: ALL** 

12.11 KZPRERC2717454 - MURCHISON (MKHOLOMBE) TO PORT SHEPSTONE

FROM MURCHISON TAXI RANK TURN LEFT INTO MAIN HARDING ROAD AND TURN LEFT INTO MKHOLOMBE RETURN BACK INTO CROSS MAIN HARDING ROAD INTO PALM ROAD (MERLEWOOD) AND TURN RIGHT (UNKNOWN ROAD) BACK INTO MAIN HARDING ROAD PROCEED TO PASS MARBURG AND TURN LEFT INTO NELSON MANDELA DRIVE PICK AND DROP ALONG THE WAY TURN RIGHT INTO RYDER STREET ANOTHER RIGHT INTO DENNIS SHEPSTONE ROAD AND LEFT INTO CORNER STREET PROCEED AND TURN RIGHT INTO BAZLEY CROSS R102 AND TURN LEFT INTO SINCLAIR ROAD PICK AND DROP INTO ORIBI PLAZA THEN PROCEED INTO AIKEN STREET TURN LEFT ON NELSON MANDELA DRIVE THEN RIGHT INTO RYDER STREET PROCEED INTO PORT SHEPSTONE TAXI RANK AND RETURN BACK USING THE SAME ROUTES AS DESCRIBED.



# **GAZETTE**

LGKZNG43-2023-JAN

**REGION: ALL** 

1)	Application Number: APP0149290	2)	Gazette Number: LGKZNG43-2023-JAN
3)	Applicant: ME NKALA ID NO. 6803075611088 Association: TUGELA FERRY TAXI ASSOCIATION	4)	Applicant Address: P.O BOX 101 TUGELA FERRY 3010
5)	Existing Licence Holder: NOT APPLICABLE ID NO. NOT APPLICABLE	6)	Existing Licence Holder Address: NOT APPLICABLE
7)	Type of application: NEW OPERATING LICENCE	8)	Operating Licence Number: NOTAVAILABLE
9)	Vehicle Type: MINIBUS	10)	1 X 14 (SEATED) + 0 (STANDING)
11)	Region: UMZINYATHI		
12.1	196RCN8500T620 - FROM TUGELA FERRY TAXI RANK, TURN LEFT WITH R33 MBANGWENI, OPHATE, OPHATE, THEN TURN LEFT WITH P73 TO R74, THEN WITH RETIEF, TURN LEFT WITH BELL STREET, TURN RIGHT WITH VOORTRE WITH PASSENGERS USING THE SAME ROUTE.	TURN R	RIGHT WITH R74 STRAIGHT TO RETIEF STREET, THEN TURN LEFT
12.2	196RCN8500T636 - FROM TUGELA FERRY TAXI RANK TURN LEFT INTO R33, STATION, CARRY ON WITH R33 TO WILSON STREET TILL SECOND ROBOTS, TURN LEFT TO DUNDEE TAXI RANK, DROP OFF AND PICK UP AND RETURN	, TURN L	LEFT INTO WILSON STREET, TURN WITH VICTORIA STREET, THEN
12.3	196RCN8500T644 - FROM TUGELA FERRY TAXI RANK TURN LEFT INTO R33, PASS MANDLENI, PICK UP AND DROP PASS KWAPARAFFINI STRAIGHT TO N		
12.4	196RCN8500T660 - FROM TUGELA FERRY TAXI RANK TURN RIGHT INTO R33 TURN LEFT WITH P281, PASS GUNJANA PICK AND DROP AT MILWENI AREA ROUTE		

2202DH2202DH00052781 - TUGELA FERRY TO POMEROY FROM APPROVED TAXI RANK IN TUGELA FERRY INTO R33 AND PROCEED TO POMEROY TAXI RANK, RETURN ALONG THE SAME ROUTE.



# **GAZETTE**

LGKZNG43-2023-JAN

**REGION: ALL** 

1)	Application Number: APP0149292	2)	Gazette Number: LGKZNG43-2023-JAN
3)	Applicant: M ZIBULA ID NO. 7108086056086 Association: TUGELA FERRY TAXI ASSOCIATION	4)	Applicant Address: NYANDU AREA TUGELA FERRY 3010
5)	Existing Licence Holder: NOT APPLICABLE ID NO. NOT APPLICABLE	6)	Existing Licence Holder Address: NOT APPLICABLE
7)	Type of application: NEW OPERATING LICENCE	8)	Operating Licence Number: NOTAVAILABLE
9)	Vehicle Type: MINIBUS	10)	1 X 15 (SEATED) + 0 (STANDING)
11)	Region: UMZINYATHI		
12.1	196RCN8500T620 - FROM TUGELA FERRY TAXI RANK, TURN LEFT WITH R3 MBANGWENI, OPHATE, OPHATE, THEN TURN LEFT WITH P73 TO R74, THEN WITH RETIEF, TURN LEFT WITH BELL STREET, TURN RIGHT WITH VOORTR WITH PASSENGERS USING THE SAME ROUTE.	I TURN R	RIGHT WITH R74 STRAIGHT TO RETIEF STREET, THEN TURN LEFT
12.2	196RCN8500T636 - FROM TUGELA FERRY TAXI RANK TURN LEFT INTO R33, STATION, CARRY ON WITH R33 TO WILSON STREET TILL SECOND ROBOTS TURN LEFT TO DUNDEE TAXI RANK, DROP OFF AND PICK UP AND RETURN	, TURN L	LEFT INTO WILSON STREET, TURN WITH VICTORIA STREET, THEN
12.3	196RCN8500T644 - FROM TUGELA FERRY TAXI RANK TURN LEFT INTO R33, PASS MANDLENI, PICK UP AND DROP PASS KWAPARAFFINI STRAIGHT TO I		
12.4	196RCN8500T660 - FROM TUGELA FERRY TAXI RANK TURN RIGHT INTO R3 TURN LEFT WITH P281, PASS GUNJANA PICK AND DROP AT MILWENI AREA ROUTE		
12.5	2202C722068T10052777 - TUGELA FERRY TO PIETERMARITZBURG FROM APPROVED TAXI RANK IN TUGELA FERRY INTO R33 PASS GREYTOW PIETERMARITZBURG TAXI RANK, RETURN ALONG FORWARD ROUTE IN RE		NEW HANOVER INTO OLD GREYTOWN ROAD INTO
12.6	2202DH1205GJ10052783 - TUGELA FERRY TO JOHANNESBURG: FROM APPROVED RANK IN TUGELA FERRY PASS POMEROY,DUNDEE PASS HEIDELBURG INTO N3 PROCEED TO JOHANNESBURG TAXI RANK OFFLOAL		
12.7	2202DH2202DH00052781 - TUGELA FERRY TO POMEROY FROM APPROVED TAXI RANK IN TUGELA FERRY INTO R33 AND PROCEED	ГО РОМЕ	EROY TAXI RANK, RETURN ALONG THE SAME ROUTE.

2202DH2206LS10052782 - TUGELA FERRY TO DURBAN
FROM APPROVED TAXI RANK IN TUGELA FERRY TO DURBAN
FROM APPROVED TAXI RANK IN TUGELA FERRY INTO R33 PASS GREYTOWN PASS NEW HANOVER INTO OLD GREYTOWN ROAD INTO N3 DROP OFF
PASSENGERS ONLY AT PINETOWN M13, BACK INTO N3 INTO ALICE STREET DROP AND LOAD PASSENGERS, RETURN ALONG THE FORWARD ROUTE
IN RESERVE.



# **GAZETTE**

LGKZNG43-2023-JAN

1)	Application Number: APP0149295	2)	Gazette Number: LGKZNG43-2023-JAN
3)	Applicant: N MADONDO ID NO. 4912090349087 Association: TUGELA FERRY TAXI ASSOCIATION	4)	Applicant Address: P.O BOX 418 TUGELA FERRY 3010
5)	Existing Licence Holder: NOT APPLICABLE ID NO. NOT APPLICABLE	6)	Existing Licence Holder Address: NOT APPLICABLE
7)	Type of application: NEW OPERATING LICENCE	8)	Operating Licence Number: NOTAVAILABLE
9)	Vehicle Type: MINIBUS	10)	1 X 15 (SEATED) + 0 (STANDING)
11)	Region: UMZINYATHI		
12.1	196RCN8500T620 - FROM TUGELA FERRY TAXI RANK, TURN LEFT WITH R33 TO KWA-KOPI, THEN KWAKOPI TURN RIGHT WITH P128 PASS MBANGWENI, OPHATE, OPHATE, THEN TURN LEFT WITH P73 TO R74, THEN TURN RIGHT WITH R74 STRAIGHT TO RETIEF STREET, THEN TURN LEFT WITH RETIEF, TURN LEFT WITH BELL STREET, TURN RIGHT WITH VOORTREKKER STREET TO WEENEN TAXI RANK DROP OFF AND RETURN BACK WITH PASSENGERS USING THE SAME ROUTE.		
12.2	196RCN8500T636 - FROM TUGELA FERRY TAXI RANK TURN LEFT INTO STATION, CARRY ON WITH R33 TO WILSON STREET TILL SECOND ROB TURN LEFT TO DUNDEE TAXI RANK, DROP OFF AND PICK UP AND RETU	OTS, TURN L	EFT INTO WILSON STREET, TURN WITH VICTORIA STREET, THEN
12.3	196RCN8500T644 - FROM TUGELA FERRY TAXI RANK TURN LEFT INTO PASS MANDLENI, PICK UP AND DROP PASS KWAPARAFFINI STRAIGHT		
12.4	196RCN8500T660 - FROM TUGELA FERRY TAXI RANK TURN RIGHT INTO R33 PASS HOSPITAL, PASS NGIDI PICK UP AND DROP OFF PASS CWAKA THEN TURN LEFT WITH P281, PASS GUNJANA PICK AND DROP AT MILWENI AREA OR MZWENI AND RETURN WITH THE PASSENGERS USING THE SAME ROUTE		
12.5	2202C722068T10052777 - TUGELA FERRY TO PIETERMARITZBURG FROM APPROVED TAXI RANK IN TUGELA FERRY INTO R33 PASS GREY PIETERMARITZBURG TAXI RANK, RETURN ALONG FORWARD ROUTE IN		NEW HANOVER INTO OLD GREYTOWN ROAD INTO
12.6	2202DH1205GJ10052783 - TUGELA FERRY TO JOHANNESBURG: FROM APPROVED RANK IN TUGELA FERRY PASS POMEROY,DUNDEE F HEIDELBURG INTO N3 PROCEED TO JOHANNESBURG TAXI RANK OFFL		
12.7	2202DH2202DH00052781 - TUGELA FERRY TO POMEROY FROM APPROVED TAXI RANK IN TUGELA FERRY INTO R33 AND PROCE	ED TO POME	ROY TAXI RANK, RETURN ALONG THE SAME ROUTE.
12.8	2202DH2206LS10052782 - TUGELA FERRY TO DURBAN FROM APPROVED TAXI RANK IN TUGELA FERRY INTO R33 PASS GREYTOWN PASS NEW HANOVER INTO OLD GREYTOWN ROAD INTO N3 DROP OFF PASSENGERS ONLY AT PINETOWN M13, BACK INTO N3 INTO ALICE STREET DROP AND LOAD PASSENGERS, RETURN ALONG THE FORWARD ROUTE IN RESERVE.		



LGKZNG43-2023-JAN

**REGION: ALL** 

1)	Applica	auon Number: AFF014	9290

3) Applicant: S MADONDO ID NO. 8708206063083

Association: TUGELA FERRY TAXI ASSOCIATION

Existing Licence Holder: NOT APPLICABLE 5)

**ID NO. NOT APPLICABLE** 

Type of application: NEW OPERATING LICENCE 7)

Vehicle Type: MINIBUS 9) Region: UMZINYATHI 11)

2) Gazette Number: LGKZNG43-2023-JAN

4) Applicant Address: O BOX 34 TUGELA FERRY

Existing Licence Holder Address: NOT APPLICABLE 6)

Operating Licence Number: NOTAVAILABLE 8)

1 X 14 (SEATED) + 0 (STANDING) 10)

12.1	196RCN8500T620 - FROM TUGELA FERRY TAXI RANK, TURN LEFT WITH R33 TO KWA-KOPI, THEN KWAKOPI TURN RIGHT WITH P128 PASS
	MBANGWENI, OPHATE, OPHATE, THEN TURN LEFT WITH P73 TO R74, THEN TURN RIGHT WITH R74 STRAIGHT TO RETIEF STREET, THEN TURN LEFT
	WITH RETIEF, TURN LEFT WITH BELL STREET, TURN RIGHT WITH VOORTREKKER STREET TO WEENEN TAXI RANK DROP OFF AND RETURN BACK
	WITH PASSENGERS USING THE SAME ROUTE.

196RCN8500T636 - FROM TUGELA FERRY TAXI RANK TURN LEFT INTO R33, FOLLOW R33 PASS CWAKA, PASS POMEROY, PASS HELPMEKAAR POLICE STATION, CARRY ON WITH R33 TO WILSON STREET TILL SECOND ROBOTS, TURN LEFT INTO WILSON STREET, TURN WITH VICTORIA STREET, THEN TURN LEFT TO DUNDEE TAXI RANK, DROP OFF AND PICK UP AND RETURN BACK WITH PASSENGERS USING THE SAME ROUTE.

12.3 196RCN8500T644 - FROM TUGELA FERRY TAXI RANK TURN LEFT INTO R33, FOLLOW R33, TURN RIGHT INTO P1272 PASS SIVIVANENI PICK AND DROP, PASS MANDLENI, PICK UP AND DROP PASS KWAPARAFFINI STRAIGHT TO MANDLENI DROP OFF AND PICK UP AND RETURN USING THE SAME ROUTE

12.4 196RCN8500T660 - FROM TUGELA FERRY TAXI RANK TURN RIGHT INTO R33 PASS HOSPITAL, PASS NGIDI PICK UP AND DROP OFF PASS CWAKA THEN TURN LEFT WITH P281, PASS GUNJANA PICK AND DROP AT MILWENI AREA OR MZWENI AND RETURN WITH THE PASSENGERS USING THE SAME

12.5 2202DH1205GJ10052783 - TUGELA FERRY TO JOHANNESBURG:

FROM APPROVED RANK IN TUGELA FERRY PASS POMEROY, DUNDEE PASS NEW CASTLE PASS VOLKSRUST, STANDERTON PASS BALFOUR INTO HEIDELBURG INTO N3 PROCEED TO JOHANNESBURG TAXI RANK OFFLOAD, LOAD AND RETURN ALONG THE FORWARD ROUTE IN RESERVE.

2202DH2202DH00052781 - TUGELA FERRY TO POMEROY 12.6

FROM APPROVED TAXI RANK IN TUGELA FERRY INTO R33 AND PROCEED TO POMEROY TAXI RANK, RETURN ALONG THE SAME ROUTE.



LGKZNG43-2023-JAN

1)	Application Number: APP0149298	2)	Gazette Number: LGKZNG43-2023-JAN
3)	Applicant: S MADONDO ID NO. 8708206063083 Association: TUGELA FERRY TAXI ASSOCIATION	4)	Applicant Address: P.O BOX 34 TUGELA FERRY 3010
5)	Existing Licence Holder: NOT APPLICABLE ID NO. NOT APPLICABLE	6)	Existing Licence Holder Address: NOT APPLICABLE
7)	Type of application: NEW OPERATING LICENCE	8)	Operating Licence Number: NOTAVAILABLE
9)	Vehicle Type: MINIBUS	10)	1 X 15 (SEATED) + 0 (STANDING)
11)	Region: UMZINYATHI		
12.1	196RCN8500T620 - FROM TUGELA FERRY TAXI RANK, TURN LEFT WITH R3 MBANGWENI, OPHATE, OPHATE, THEN TURN LEFT WITH P73 TO R74, THEI WITH RETIEF, TURN LEFT WITH BELL STREET, TURN RIGHT WITH VOORTF WITH PASSENGERS USING THE SAME ROUTE.	N TURN R	IGHT WITH R74 STRAIGHT TO RETIEF STREET, THEN TURN LEFT
12.2	196RCN8500T644 - FROM TUGELA FERRY TAXI RANK TURN LEFT INTO R33 PASS MANDLENI, PICK UP AND DROP PASS KWAPARAFFINI STRAIGHT TO		
12.3	2202DH1205GJ10052783 - TUGELA FERRY TO JOHANNESBURG: FROM APPROVED RANK IN TUGELA FERRY PASS POMEROY,DUNDEE PAS HEIDELBURG INTO N3 PROCEED TO JOHANNESBURG TAXI RANK OFFLOA		
12.4	2202DH2206LS10052782 - TUGELA FERRY TO DURBAN FROM APPROVED TAXI RANK IN TUGELA FERRY INTO R33 PASS GREYTOV PASSENGERS ONLY AT PINETOWN M13, BACK INTO N3 INTO ALICE STREE IN RESERVE.		



WE PICK AND DROP PASSENGERS TO AND FROM.

# **GAZETTE**

LGKZNG43-2023-JAN

1)	Application Number: APP0149299	2)	Gazette Number: LGKZNG43-2023-JAN
3)	Applicant: MW MASONDO ID NO. 9209146306087 Association: TUGELA FERRY TAXI ASSOCIATION	4)	Applicant Address: P.O BOX 93 TUGELA FERRY 3010
5)	Existing Licence Holder: NOT APPLICABLE ID NO. NOT APPLICABLE	6)	Existing Licence Holder Address: NOT APPLICABLE
7)	Type of application: NEW OPERATING LICENCE	8)	Operating Licence Number: NOTAVAILABLE
9)	Vehicle Type: MINIBUS	10)	1 X 14 (SEATED) + 0 (STANDING)
11)	Region: UMZINYATHI		
12.1	196RCN8500T620 - FROM TUGELA FERRY TAXI RANK, TURN LEFT WITH MBANGWENI, OPHATE, OPHATE, THEN TURN LEFT WITH P73 TO R74, T WITH RETIEF, TURN LEFT WITH BELL STREET, TURN RIGHT WITH VOO WITH PASSENGERS USING THE SAME ROUTE.	HEN TURN F	RIGHT WITH R74 STRAIGHT TO RETIEF STREET, THEN TURN LEFT
12.2	196RCN8500T636 - FROM TUGELA FERRY TAXI RANK TURN LEFT INTO STATION, CARRY ON WITH R33 TO WILSON STREET TILL SECOND ROE TURN LEFT TO DUNDEE TAXI RANK, DROP OFF AND PICK UP AND RET	OTS, TURN I	LEFT INTO WILSON STREET, TURN WITH VICTORIA STREET, THEN
12.3	196RCN8500T660 - FROM TUGELA FERRY TAXI RANK TURN RIGHT INTO TURN LEFT WITH P281, PASS GUNJANA PICK AND DROP AT MILWENI A ROUTE		
12.4	2202DH1205GJ10052783 - TUGELA FERRY TO JOHANNESBURG: FROM APPROVED RANK IN TUGELA FERRY PASS POMEROY, DUNDEE I HEIDELBURG INTO N3 PROCEED TO JOHANNESBURG TAXI RANK OFFL		
12.5	2202DH2202DH00052781 - TUGELA FERRY TO POMEROY FROM APPROVED TAXI RANK IN TUGELA FERRY INTO R33 AND PROCE	ED TO POMI	EROY TAXI RANK, RETURN ALONG THE SAME ROUTE.
12.6	2202DH2206LS10052782 - TUGELA FERRY TO DURBAN FROM APPROVED TAXI RANK IN TUGELA FERRY INTO R33 PASS GREY PASSENGERS ONLY AT PINETOWN M13, BACK INTO N3 INTO ALICE STI IN RESERVE.		
12.7	KZPRERC2712652 - FROM TUGELA FERRY TAXI TURN LEFT INTO CARR MHLANGANE, PASS JOLWAYO, PASS MASHUNKA, PASS NKASENI INTO AND RETURN ALONG THE SAME ROUTE.		



LGKZNG43-2023-JAN

**REGION: ALL** 

Application Number: APP0149302 Gazette Number: LGKZNG43-2023-JAN 1) 2) 3) Applicant: NP GUMBI 4) Applicant Address: O BOX 420 ID NO. 7805030511088

Association: AMANGWE-BHEKUZULU TAXI ASSOCIATION LOSKOP 3330 Existing Licence Holder: NG MBELU **Existing Licence Holder Address:** 5) 6) ID NO. 7907070378087 P O BOX 420 LOSKOP **KWAZULU- NATAL** Type of application: NORMAL TRANSFER Operating Licence Number: LGKZN0303000425 7) 8) Vehicle Type: MINIBUS 1 X 15 (SEATED) + 0 (STANDING) 9) 10) Region: UTHUKELA 11) 12.1 2001A12202EN10053929 - LOSKOP - ESTCOURT 2001A12202EN10053929 - LOSKOP - ESTCOURT FROM AMANGWE TAXI RANK, LOSKOP ROAD P10 VIA VOVAY ROAD A1308, GONGO ROADA1307, EMANGWENI ROAD L468, NKOMOKAZINI ROAD D1252. MOTEL A1310 NKOMAKAZINI VIA BLOSE D1252, MJWAELI & MOYENI D214, DLANGALAIA STORE, CHOTHWANE PRIMARY SCHOOL, MDUNTSHINI, BONKUHLE HIGH SCHOOL, BATA CO GO TO KWAMDAKANE, LINDOKUHLE STORE, JAFTA STORE, MAYISELA BOTTLE STORE GO TO P10 TOBROOMCLIFFE TO ALEXANDR STREET INTO TAXI RANK. FROM ESTCOURT TOWN PICK UP AT TAXI RANK, ALEXANDRA STREET, JOIN P10 TO MAYISEIA BOTTLE STORE OFF LOADING AND PICKING UP AT JAFTA STORE, LINDOKUHLE, BATA CO, JOINP214 MOYENI, BONOKUHLE, MJWAYELI, DLANGALALA STORE, CHOTHWANE PRIMARY SCHOOL TO AMANGWE TAXI RANK 12.2 2202EN2202EN00053909 - LOSKOP TO EMMAUS FROM AMANGWE TRIBAL COURT (TAXI RANK), TAKE LEFT TO P10, LOADING AND OFFLOADING PASSENGERS, PROCEED STRAIGHT UNTIL TAKE LEFT TO EMMAUS HOSPITAL, OFFLOADING ONLY, TAKE RIGHT TO EMMAUS TAXI RANK, OFFLOADING, LOADING PASSENGERS AND RETURN, FROM EMMAUS TAKE P1752, TURN RIGHT TO P10, STRAIGHT TO AMANGWE TRIBAL COURT TAXI RANK. 12.3 2001A12202EN10053928 - LOSKOP TO DRAKENSBURG SUN FROM APPROVED TAXI RANK IN TRIBAL COURT TURN LEFT TO JOIN D128, TURN RIGHT TO CHURIC, SAVEMORE, BONKHULE HIGH SCHOOL, MJUREYELI PRIMARY SCHOOL, BHENGU STORE AND TURN LEFT TO JOIN R600, LOADING AND OFF LOADING AT NESS HOTEL, CHAMPAGNE SPORT, TURN RIGHT TO JOIN SOUTHERN SUN ROAD 12.4 2001A12202EN10053912 - DRYCOTT TO ESTCOURT FROM DRYCOTT TAKE P28, KWA NATHAM, TURN RIGHT D75 COTINA, PICK UP PASSENGERS AND OFF LOADING PASSENGERS AT TATAZELA HIGH SCHOOL, CLINIC, TURN RIGHT JOIN P28, SKHAKHANE STORE, BHEKUZULU PRIMARY SCHOOL, JOIN LOMODE ROAD 1384/5, PICK UP PASSENGERS AT KWAMKHWANAZI STORE, NEW CANAAN SCHOOL, PASS ROSEDALE, TURN LEFT JOIN P10, PICK UP AT DRYCOTT STORE, EMKHUNJINI AND TENSION, TURN RIGHT TO MAHLUBI HIGH SCHOOL, LOADING AND OFF-LOADING PASSENGERS, TURN BACK TO P10, TURN RIGHT TO JOIN BHONDWE EPHANGWENI AND BACK JOIN P10, AGAIN LOADING AT ENNERSDALE, TURN RIGHT TO SATABANE STORE, LOADING AND OFF-LOADING PASSENGERS, TURN TO P10, MOORLEIGH, JOIN BROOMCLIFF ROAD, TONGAAT MASONITE, TURN RIGHT TO JOIN ALEXANDRA STREET, TURN RIGHT TO HARDING STREET TO ESTCOURT HOSPITAL, TURN TO ESTCOURT TAXI RANK, PICK UP PASSENGERS AND LOADING PASSENGERS. FROM ESTCOURT TAXI RANK TURN LEFT TO ALEXANDRA STREET, JOIN BROOMCLIFFE ROAD, TURN RIGHT TO JOIN P10, NO PICKING UP PASSENEGSR AT MOERIGH, TENSION, DRYCOTT (CONDITION 3 TO APPLY) 12.5 2001A12202DH10053910 - LOSKOP TO LADYSMITH FROM AMANGWE TRIBAL COURT (TAXI RANK), TAKE LEFT JOIN P10, PROCEED STRAIGHT, TAKE RIGHT JOIN R600, STRAIGHT TO SPRINGFIELD (WINTERTON), TURN RIGHT STRAIGHT TO LADYSMITH, OFFLOADING PASSENGERS, LOADING AND RETURN, STRAIGHT TO WINTERTON, TAKE SPRINGFIELD, JOIN R600, PROCEED TO P10, TURN RIGHT TO AMANGWE TRIBAL COURT TAXI RANK, PICK UP PASSENGERS AND OFFLOADING 12.6 2001A12202ER10053911 - LOSKOP TO BERGVILLE FROM AMANGWE TRIBAL COURT (TAXI RANK), TAKE LEFT JOIN P10, LOADING AND TURN RIGHT TO R600, STRAIGHT PASS WINTERTON, NO LOADING PASSENGERS, STRAIGHT TO BERGVILLE TAXI RANK, OFFLOADING PASSENGERS.. FROM BERGVILLE, NO LOADING PASSENGERS, TAKE SPRINGFIELD ROAD TO WINTERTON, BACK TO R600, TURN LEFT TO P10 BACK TO AMANGWE TRIBAL COURT (TAXI RANK). 12.7 2202EN2202EN00053913 - WHITE MOUNTAIN POLICE STATION TO ESCOURT FROM WHITE MOUNTAIN POLICE STATION, TAKE P28, LOADING PASSENGERS THERE, DRIVE THROUGH BHEKUZULU AREA, PASS TATAZELA HIGH SCHOOL, TURN RIGHT TO P10 TENSION, MORLEGH, JOIN BROOM CLIFF ROAD TO ALEXANDRA STREET, TOWARDS TAXI RANK, LOADING PASSENGERS AND RETURN. 12.8 2001A12202EF00053914 - LOSKOP TO WINTERTON FROM AMANGWE TRIBAL COURT (TAXI RANK), TAKE LEFT JOIN P10, LOADING AND OFF LOADING, TURN RIGHT TO R600, STRAIGHT TO WINTERTON, LOADING AND OFFLOADING, LOADING AT WINTERTON AND RETURN ALONG THE SAME ROUTE 12.9 2202EN2202EN00053915 - NKOMOKAZINI TO ESCOURT FROM NKOMOKAZINI TAKE MOTEL ROAD, TURN LEFT TO P10, OFFLOADING PASSENGERS, BATA SHOE COMPANY, LINDOKUHLE STORE, JAFTER STORE, ROSEDALE, DRYCOTT, TENSION, MORLEGH, JOIN BROOMCLIFF ROAD TO ALEXANDRA STREET TOWARDS TAXI RANK, OFFLOADING, LOADING PASSENGERS AND RETURN ALONG THE SAME ROUTE. 12.10 2001A12202EN10053918 - ROSEDALE TO ESTCOURT FROM ROSEDALE LOADING PASSENGERS, TURN RIGHT TO P10, PASS DRYCOTT, TENSION, MORLEGH, JOIN BROOMCLIFF ROAD TO ALEXANDRA STREET TOWARDS TAXI RANK, OFFLOADING, LOADING PASSENGERS AND RETURN ALONG THE SAME ROUTE. 12.11 2202EN2202EN00053919 - KWAVALA TO ESTCOURT FROM KWAVALA, MANDABENI, MADIPHINI, TURN RIGHT TO JOIN D1252, BUTHELEZI GARAGE, PICK UP PASSENGERS AND LOADING TURN RIGHT JOIN P10, OFFLOADING PASSENGERS, NO LOADING PASSENGERS AT BATA SHOE COMPANY, LINDOKUHLE STORE, JAFTER STORE, ROSEDALE, DRYCOTT, TENSION, MORLEGH, JOIN BROOMCLIFF ROAD TO ALEXANDRA STREET TOWARDS TAXI RANK, OFFLOADING, LOADING PASSENGERS AND RETURN ALONG THE SAME ROUTE.



LGKZNG43-2023-JAN

**REGION: ALL** 

| 12.12 | 2202EN2202EN00053920 - MADOLOBHENI TO ESTCOURT

FROM MADOLOBHENI TAKE D1252, DLOTSHENI, MZONZWQANE, SIMANGAMEHLO, LOADING PASSENGERS THERE, PASS HADEBE STORE, MAGQAWE, MYANGWENI, EMADOLOBHENI, KWAVAL, MANDABENI, MADIPHINI, TURN RIGHT TO JOIN D1252, BUTHELEZI GARAGE, PICK UP PASSENGERS AND LOADING TURN RIGHT JOIN P10, OFFLOADING PASSENGERS, NO LOADING P[ASSENGERS AT BATA SHOE COMPANY, LINDOKUHLE STORE, JAFTEER STORE, ROSEDALE, DRYCOTT, TENSION, MORLEGH, JOIN BROOMCLIFF ROAD TO ALEXANDRA STREET TOWARDS TAXI RANK, OFFLOADING, LOADING PASSENGERS AND RETURN ALONG THE SAME ROUTE.

12.13 | 2202EN2202EN00053921 - MANDEBENI TO ESTCOURT

FROM MANDABENI, MADIPHINI, TURN RIGHT TO JOIN D1252, BUTHELEZI GARAGE, PICK UP AND LOADING PASSENGERS, TURN RIGHT JOIN P10, OFFLOADING PASSENGERS, NO LOADING PASSENGERS AT BATA SHOE COMPANY, LINDOKUHLE STORE, JAFTER STORE, ROSEDALE, DRYCOTT, TENSION, MERLEGH, JOIN BROOMCLIFF ROAD TO ALEXANDRA STREET TOWARDS TAXI RANK OFFLOADING, LOADING PASSENGERS AND RETURN AND RETURN ALONG THE SAME ROUTE.

12.14 2202EN2202EN00053922 - MAKEKENI TO ESTCOURT

FROM MAKEKENI TO MADIPHINI, TURN RIGHT TO JOIN D1252, BUTHELEZI GARAGE, PICK UP PASSENGERS AND LOADING PASSENGERS, TURN RIGHT JOIN P10, OFFLOADING PASSENGERS, NO LOADING PASSENGERS AT BATA SHOE COMPANY, LINDOKUHLE STORE, JAFTER STORE, ROSEDALE, DRYCOTT, TENSION, MORLEGH, JOIN BROOMCLIFF ROAD TO ALEXANDRA STREET TOWARDS TAXI RANK, OFFLOADING, LOADING PASSENGERS AND RETURN AND RETURN ALONG THE SAME ROUTE.

12.15 | 2202EN2202EN00053923 - NGODINI TO ESTCOURT

FROM NGODINI TO MAKEKENI TO MADIPHINI, TURN RIGHT TO JOIN D1252, BUTHELEZI GARAGE, PICK UP PASSENGERS AND LOADING PASSENGERS, TURN RIGHT JOIN P10, OFFLOADING PASSENGERS, NO LOADING PASSENGERS AT BATA SHOE COMPANY, LINDOKUHLE STORE, JAFTER STORE, ROSEDALE, DRYCOTT, TENSION, MORLEGH, JOIN BROOMCLIFF ROAD TO ALEXANDRA STREET TOWARDS TAXI RANK, OFFLOADING, LOADING PASSENGERS AND RETURN.

FROM ESTCOURT TAXI RANK, TURN LEFT TO ALEXANDRA STREET, JOIN BROOMCLIFF ROAD, TURN RIGHT JOIN P10, NO PICKING PASSENGERS AT MOERIGH, TENSION, DRYCOTT, ROSEDALE, JAPHTAR STORE, BATA SHOE COMPANY, TURN LEFT JOIN D1252, PICK UP PASSENGERS AND OFFLOADING PASSENGERS AT KWABUTHELEZI STORE, MADIPHINI TO NGODINI. (TO PROVIDE A RANK PERMIT)

12.16 2202EN2202EN00053924 - NYEZANE TO ESTCOURT

FROM NYEZANE TAKE D1252 TO MADIPHINI, TURN RIGHT TO JOIN D1252, BUTHELEZI GARAGE, LOADING PASSENGERS, TURN RIGHT JOIN P10, OFFLOADING PASSENGERS, NO LOADING PASSENGERS AT BATA SHOE COMPANY, LINDOKUHLE STORE, JAFTER, STORE, ROSEDALE, DRYCOTT, TENSION, MORLEGH, JOIN BROOMCLIFF ROAD TO ALEXANDRA STREET TOWARDS TAXI RANK OFFLOADING, LOADING PASSENGERS AND RETURN ALONG THE SAME ROUTE.

12.17 2202EN2202EN00053925 - MQEDANDABA TO ESTCOURT

FROM MQEDANDABA TAKE MOTEL ROAD, LOADING PASSENGERS THERE, JOIN P10, PASS DLANGALALA STORE, MDUNTSHINI, MJWAYELI, BHENGU STORE, SAVEMORE, CLINIC, BATA SHOE COMPANY, KWAMDAKANE, LOSKOP POLICE STATION, LINDOKUHLE STORE, JAFTER STORE, ROSEDALE, DRYCOTT, TENSION, MORLEGH JOIN BROOMCLIFF ROAD TO ALEXANDRA STREET TOWARDS TAXI RANK, OFFLOADING, LOADING AND RETURN ALONG THE SAME ROUTE.

RETURN.

FROM ESTCOURT TAXI RANK, TURN LEFT TO ALEXANDRA STREET, JOIN BROOMCLIFFE ROAD, TURN RIGHT P10, NO PICKING PASSENGERS AT MOERIGH, TENSION, DRYCOTT, PICK UP PASSENGERS AT ROSEDALE, JAPHTAR STORE, TURN RIGHT TO MQEDANDABA.

12.18 | 2202EN2202EN00053926 - TATANE TO ESTCOURT

FROM TATANE TAKE ROAD P10 TO ESTCOURT LOADING PASSENGERS AT AMANGWE TAXI RANK, PASS BATA SHOE COMPANY, ALONG THE WAY, PASS LINDOKUHLE STORE, JAFTER STORE, ROSEDALE, NO LOADING PASSENGERS AT DRYCOTT, TENSION, MORLEGH, JOIN BROOMCLIFF ROAD TO ALEXANDRA STREET TOWARDS TAXI RANK, OFFLOADING, LOADING PASSENGERS.

RETURN

FROM ESTCOURT TAXI RANK, TURN LEFT TO ALEXANDRA STREET, JOIN BROOMCLIFFE ROAD, TURN RIGHT JOIN P10, NO PICKING UP PASSENGERS AT MOERIGHT, TENSION, DRYCOTT, PICK UP PASSENGERS AT ROSEDALE, JAPTHAR STORE, BATA SHOE COMPANY, STRAIGHT TO AMANGWE TRIBAL COURT TAXI RANK.

12.19 2001A12202EN10053927 - LOSKOP TO ESTCOURT

FROM DLANGALALA STORE LOSKOP MDUTSHINI JOIN D214 MJWAYELI PRIMARY SCHOOL BHENGU STORE. SAVE MOR STORE, CLINIC JOIN P10 LOADING, BATA SHOE CO. KWAMDAKANE, LOSKOP POLICE STATION, LINDOKUHLE DRYCOTT STORE OFF – LOADING TENISIN MOONILIEGH TURN LEFT JOIN BROOMCLIFF ROAD, TONGAAT, MASONITE TURN RIGHT JOIN ALEXANDRA STREET TURN RIGHT COME TO ESTCOURT.

FROM ESTCOURT TAXI RANK TURN LEFT TO PHILIP STREET AND TURN RIGHT TO LOSKOP ROAD P10 TO AMANGWE TAXI RANK AND RETURN.

12.20 2202EN2202EN00053930 - MYANGWENI TO ESTCOURT

FROM AMANGWE TAXI RANK VIA D1252 MYANGWENI, SLIMANGAMEHLO, EMADOLOBHENI, MFOLOMA, NYAMAMBI, MANDABENI, NGODINI OFF LOADING AT LOSKOP AT THE P10 NO LOADING GO TO ESTCOURT TAXI RANK VIA BROOMCLIFF ROAD TO ALEXANDRA STREET INTO TAXI RANK.

2)



#### GAZETTE

LGKZNG43-2023-JAN

**REGION: ALL** 

Application Number: APP0149305 1)

3) Applicant: N MBHELE

ID NO. 7309215341080 Association: KLIPRIVER TAXI ASSOCIATION

Existing Licence Holder: MS MBHELE 5)

ID NO. 4210265493081

Gazette Number: LGKZNG43-2023-JAN

4) Applicant Address: O BOX 1861 LADYSMITH 3370

**Existing Licence Holder Address:** 6)

P.O BOX 1861 LADYSMITH KWAZULU-NATAL

Operating Licence Number: LGKZN0303001226 8)

1 X 14 (SEATED) + 0 (STANDING) 10)

Type of application: RENEWAL AND DECEASED TRANSFER 7)

Vehicle Type: MINIBUS 9) Region: UTHUKELA 11)

2202DH2202DH00051140 - FROM KLIPRIVER TAXI RANK TO POINTS WITHIN THE PROVINCE OF KWAZULU-NATAL ONLY. NO PICKING UP OR SETTING 12.1 DOWN OF PASSENGERS EN ROUTE

12.2 2202DF2100BF00051108 - WATERSMEET TO LADYSMITH / LYELL STREET TAXI RANK.

INBOUND

FROM APPROVED WATERSMEET TAXI RANK INTO WATERSMEET ROAD, LOAD, HLATHINI LOAD, GCABHANE LOAD, GCIZELA LOAD, PROCEED WITH WATERSMEET ROAD, TO PEACE TOWN, OFF LOAD PASSENGERS AND PROCEED WITH WATERSMEET ROAD, TURN LEFT INTO RIOS HARRISMITH ROAD, ALONG HARRISMITH ROAD, TURN LEFT INTO ROCCED WITH WATERSMEET ROAD, TURN LEFT INTO ROCCED INTO ALEXANDRA STREET, ALONG ALEXANDRA STREET, TURN RIGHT INTO LYELL STREET ALONG LYELL STREET, TURN LEFT INTO LYELL STREET TAXI RANK.

FROM HARRISMITH ROAD INTO KING STREET ALONG KING STREET, TURN LEFT LYELL STREET, ALONG LYELL STREET, TURN RIGHT INTO LYELL STREET TAXI RANK

OUTBOUND.

FROM LYELL STREET TAXI RANK, TURN LEFT INTO QUEEN STREET, LEFT INTO LYELL STREET, ALONG LYELL STREET, TURN RIGHT INTO KING STREET, INTO PORT ROAD, INTO HARRISMITH ROAD, INTO R103, TURN RIGHT INTO WATERSMEET ROAD, PROCEED TO PEACETOWN LOAD, PROCEED INTO WATERSMEET ROAD INTO GCIZELA OFF LOAD AND LOAD INTO GCABHANE OFF LOAD AND LOAD, TO HLATHINI OFFLOAD AND LOAD.

FROM LYELL STREET TAXI RANK, TURN LEFT INTO QUEEN STREET, ALONG QUEEN STREET, TURN LEFT INTO KEAT STREET, TURN RIGHT INTO PORT ROAD INTO HARRISMITH ROAD, INTO R103, TURN RIGHT WATERSMEET ROAD, PROCEED TO PEACE TOWN, LOAD PASSENGERS, PROCEED INTO WATERSMEET ROAD, INTO GCIZELA, OFF LOAD AND LOAD PASSENGERS TO HLATHINI OFF LOAD AND LOAD PASSENGERS.

12.3 2202DH2202DH00051141 - CONDITIONS/RESTRICTIONS

PASSENGERS MAY BE PICKED UP AND/OR SET DOWN ONLY AT DESIGNATED TAXI BANK OR TAXI STOP, WHICH SHALL EXCLUDE BUS STOPS

ON THE INBOUND TRIP TO DURBAN, NEWCASTLE, DUNDEE, COLENSO, GREYTOWN NO PASSENGERS MAY BE PICKED UP ENROUTE FROM LEAVING THE MAGISTERIAL OF KLIPRIVER UNTIL REACHING THE DESTINATION RANK.

ON THE RETURN TRIP TO KKLIPRIVER, NO PASSENGERS MAY BE SET DOWN UNTIL REACHING THE MAGISTERIAL DISTRICT OF KLIPRIVER.

ENTRY OR RANKING ON PRIVATE PROPERTY IS NOT PERMITTED WITHOUT PERMISSION OF THE LANDLORD, A COPY OF WHICH MUST BE SUPPLIED TO THE BOARD BEFORE ISSUE OPERATING LICENCE.

WITHOUT HAVING ENTERED INTO AN AGREEMENT WITH OTHER OPERATORS ON A COMMON ROUTE, AS CONTEMPLATED BY SECTION 88 (2) (B) OF ACT 22 OF 2000, THE PICKING UP OR SETTING DOWN OF PASSENGERS ON SUCH ROUTE IS NOT PERMITTED. A COPY OF SUCH AGREEMENT MUST BE SUPPLIED TO THE BOARD.

AT RANKS, WHETHER ON -STREET OR OFF-STREET, ONLY THE TAXIS THAT CAN BE ACCOMMODATED IN THE DEMARCATED AREA MAY OCCUPY THE RANK, EXCESS VEHICLES MUST HOLD ELSEWHERE AT DESIGNATED HOLDING AREAS.

RANK PERMITS OR LETTERS OF AUTHORITY MUST BE PRODUCED IN RESPECT OF ALL RANKS IN MUNICIPAL ARREARS, IN PARTICULAR MAJOR TOWNS AND CITIES.

THE ALLOCATION OF ANY ROUTE OR PORTION OF A ROUTE IS SUBJECT TO THE CONDITION THAT IT HAS BEEN APPROVED AND ALLOCATED IN GOOD FAITH AND THAT SUCH ROUTE WILL BE INVALID SHOULD IT TRANSPIRE THAT THE ROUTE OR PORTION THEREOF WILL, OR HAS CAUSED CONFLICT DUE TO IT HAVING BEEN APPROVED BASED ON INCORRECT OR FALSE INFORMATION SUPPLIED TO THE BOARD OR AS A RESULT OF AN ERROR. IN SUCH INSTANCE THE OPERATING LICENCE MUST BE RETURNED TO THE BOARD FOR CORRECTION.

THE VEHICLE MUST BE COVERED BY MOTOR VEHICLE INSURANCE AS WELL AS PERSONAL LIABILITY INSURANCE.



LGKZNG43-2023-JAN

**REGION: ALL** 

1) Application Number: APP0149307

3) Applicant: N MBHELE ID NO. 7309215341080

ID NO. 7309215341080 Association: KLIPRIVER TAXI ASSOCIATION

5) Existing Licence Holder: MS MBHELE

ID NO. 4210265493081

2) Gazette Number: LGKZNG43-2023-JAN

4) Applicant Address: P.O BOX 1861 LADYSMITH 3370

6) Existing Licence Holder Address:

P.O BOX 1861 LADYSMITH KWAZULU-NATAL

Type of application: RENEWAL AND DECEASED TRANSFER 8) Operating Licence Number: LGKZN0303001229

10) 1 X 14 (SEATED) + 0 (STANDING)

9) Vehicle Type: MINIBUS

11) Region: UTHUKELA

7)

12.1 2202F12202DH00051074 - PEACE TOWN TO LADYSMITH

2202F12202DH00051074 - PEACE TOWN TO LADYSMITH.
INBOUND: FROM KIRKINTULOCK TAXI RANK, ALONG KIRKINTULOCK ROAD, LOAD AND OFF LOAD PASSENGERS, TURN RIGHT INTO WATERSMEET
ROAD, VIA PEACETOWN, LOAD AND OFF LOAD PASSENGERS, WATERSMEET ROAD, TURN LEFT INTO R103, HARRISMITH ROAD, ALONG R103 ROAD,
TURN LEFT INTO PORT ROAD, ALONG PORT ROAD, TURN LEFT INTO KEATE STREET, PROCEED INTO ALEXANDRA STREET, TURN RIGHT INTO LYELL
STREET, TURN LEFT INTO LYELL STREET TAXI RANK OR FROM PORT ROAD INTO KING STREET, TURN LEFT INTO LYELL STREET, PROCEED AND
TURN RIGHT INTO LYELL STREET TAXI RANK.

OUTBOUND: FROM LYELL TAXI RANK, TURN LEFT INTO QUEEN STREET, TURN LEFT INTO LYELL STREET, ALONG LYELL STREET, TURN RIGHT INTO KING STREET, ALONG KING STREET, INTO PORT ROAD OR FROM LYELL STREET TAXI RANK, TURN LEFT QUEEN STREET, TURN LEFT INTO KEATE STREET, TURN RIGHT INTO PORT ROAD, TURN RIGHT INTO PORT ROAD, TURN RIGHT INTO PORT ROAD INTO PEACETOWN, OFF LOAD AND LOAD PASSENGERS, PROCEED ALONG WATERSMEET ROAD, TURN LEFT INTO KIRKINTULOCK ROAD, ALONG KIRKINTULOCK INTO KIRKINTULOCK TAXI RANK.

12.2 2202DH2202DH00051140 - FROM KLIPRIVER TAXI RANK TO POINTS WITHIN THE PROVINCE OF KWAZULU-NATAL ONLY. NO PICKING UP OR SETTING DOWN OF PASSENGERS EN ROUTE.

12.3 | 2202DH2202DH00051141 - CONDITIONS/RESTRICTIONS

PASSENGERS MAY BE PICKED UP AND/OR SET DOWN ONLY AT DESIGNATED TAXI RANK OR TAXI STOP, WHICH SHALL EXCLUDE BUS STOPS.

ON THE INBOUND TRIP TO DURBAN, NEWCASTLE, DUNDEE, COLENSO, GREYTOWN NO PASSENGERS MAY BE PICKED UP ENROUTE FROM LEAVING THE MAGISTERIAL OF KLIPRIVER UNTIL REACHING THE DESTINATION RANK.

ON THE RETURN TRIP TO KKLIPRIVER, NO PASSENGERS MAY BE SET DOWN UNTIL REACHING THE MAGISTERIAL DISTRICT OF KLIPRIVER.

ENTRY OR RANKING ON PRIVATE PROPERTY IS NOT PERMITTED WITHOUT PERMISSION OF THE LANDLORD, A COPY OF WHICH MUST BE SUPPLIED TO THE BOARD BEFORE ISSUE OPERATING LICENCE.

WITHOUT HAVING ENTERED INTO AN AGREEMENT WITH OTHER OPERATORS ON A COMMON ROUTE, AS CONTEMPLATED BY SECTION 88 (2) (B) OF ACT 22 OF 2000, THE PICKING UP OR SETTING DOWN OF PASSENGERS ON SUCH ROUTE IS NOT PERMITTED. A COPY OF SUCH AGREEMENT MUST BE SUPPLIED TO THE BOARD.

AT RANKS, WHETHER ON -STREET OR OFF-STREET, ONLY THE TAXIS THAT CAN BE ACCOMMODATED IN THE DEMARCATED AREA MAY OCCUPY THE RANK, EXCESS VEHICLES MUST HOLD ELSEWHERE AT DESIGNATED HOLDING AREAS.

RANK PERMITS OR LETTERS OF AUTHORITY MUST BE PRODUCED IN RESPECT OF ALL RANKS IN MUNICIPAL ARREARS, IN PARTICULAR MAJOR

THE ALLOCATION OF ANY ROUTE OR PORTION OF A ROUTE IS SUBJECT TO THE CONDITION THAT IT HAS BEEN APPROVED AND ALLOCATED IN GOOD FAITH AND THAT SUCH ROUTE WILL BE INVALID SHOULD IT TRANSPIRE THAT THE ROUTE OR PORTION THEREOF WILL, OR HAS CAUSED CONFLICT DUE TO IT HAVING BEEN APPROVED BASED ON INCORRECT OR FALSE INFORMATION SUPPLIED TO THE BOARD OR AS A RESULT OF AN ERROR. IN SUCH INSTANCE THE OPERATING LICENCE MUST BE RETURNED TO THE BOARD FOR CORRECTION.

THE VEHICLE MUST BE COVERED BY MOTOR VEHICLE INSURANCE AS WELL AS PERSONAL LIABILITY INSURANCE.



LGKZNG43-2023-JAN

1)	Application Number: APP0149313	2)	Gazette Number: LGKZNG43-2023-JAN
3)	Applicant: GM QUMBISA	4)	Applicant Address:
	ID NO. 7210265537082 Association: BEKEZELA TAXI OWNERS ASSOCIATION		P.O BOX 5 PORT SHEPSTONE
			4150
5)	Existing Licence Holder: NOT APPLICABLE ID NO. NOT APPLICABLE	6)	Existing Licence Holder Address: NOT APPLICABLE
7)	Type of application: NEW OPERATING LICENCE	8)	Operating Licence Number: NOTAVAILABLE
9)	Vehicle Type: MINIBUS	10)	1 X 15 (SEATED) + 0 (STANDING)
11)	Region: UGU-OGWINI		
12.1	22067A22067A00052413 - ST FAITHS TO PORT SHEPSTONE		
	FROM APPROVED TAXI RANK IN ST FAITHS TURN INTO P68/1 AND INTO P68 PORT SHEPSTONE. OFFLOAD, LOAD AND RETURN ALONG THE FORWARD		
12.2	22067A22067A00052414 - ENQANQALA TO PORT SHEPSTONE		
	FROM APPROVED TAXI RANK IN ENQANQALA TURN INTO D921, PROCEED A ALONG P68/1, INTO P68/2. PROCEED ALONG P68/2, INTO P3-1 INTO APPROV ALONG THE FORWARD ROUTE IN REVERSE.		
12.3	22067A22067A00052415 - EMVUZANA TO PORT SHEPSTONE		
	FROM APPROVED TAXI RANK IN EMVUZANA INTO A2366 AT THE T-JUNCTIOI INTO P68/2. PROCEED ALONG INTO P68/2, INTO P3-1, INTO AN APPROVED THE FORWARD ROUTE IN REVERSE.		
12.4	22067A22067A00052417 - EMVUZANA TO PORT SHEPSTONE		
	FROM APPROVED TAXI RANK IN EMVUZANA INTO A2366 AT THE T-JUNCTION INTO P68/2, PROCEED ALONG INTO P68/2, INTO P3-1, INTO AN APPROVED THE FORWARD ROUTE IN REVERSE.		
12.5	22067A22067A00052418 - NYAMANDE TO PORT SHEPSTONE		
	FROM APPROVED TAXI RANK IN NYAMANDE INTO D859, AT THE T-JUNCTION JUNCTION TURN RIGHT INTO P68/2, PROCEED ALONG P68/2, INTO P3-1 INTO RETURN ALONG FORWARD ROUTE IN REVERSE.		
12.6	22067A22067A00052419 - ST. FAITHS MISSION TO PORT SHEPSTONE		
	FROM APPROVED TAXI RANK IN ST. FAITHS MISSION TURN RIGHT INTO D92 INTO APPROVED TAXI RANK IN PORT SHEPSTONE. OFFLOAD, LOAD AND R		
12.7	22067A22067A00052420 - MAHLOMENYAMA TO PORT SHEPSTONE		
	FROM APPROVED TAXI RANK IN MAHLOMENYAMA INTO A2384 INTO, P68/2, LOAD AND RETURN ALONG THE FORWARD ROUTE IN REVERSE.	INTO P3	-1, INTO APPROVED TAXI RANK IN PORT SHEPSTONE. OFFLOAD,
12.8	22067A22067A00052421 - NQCAZOLO TO PORT SHEPSTONE		
	APPROVED TAXI RANK IN NQCAZOLO PROCEED ALONG D933 ROAD A2338 I ALONG P68/1 INTO P68/2, INTO P3-1, INTO APPROVED TAXI RANK TAXI RANK ROUTE IN REVERSE.		
12.9	22067A22067A00052422 - EMABHELENI TO PORT SHEPSTONE		
	FROM APPROVED TAX RANK IN EMABHELENI PROCEED ALONG D923, INTO P68/2, INTO P3-1, INTO APPROVED TAXI RANK IN PORT SHEPSTONE. OFFLO		
12.10	22067A22067A00052423 - MAWULENI TO PORT SHEPSTONE		
	FROM MAWULENI TO PORT SHEPSTONE: FROM APPROVED TAXI RANK IN N THE T-JUNCTION, TURN RIGHT INTO P68/1, INTO P68/2. PROCEED ALONG P OFFLOAD, LOAD AND RETURN ALONG FORWARD ROUTE IN REVERSE.		
12.11	2206F12206LS10119263 - GUBHUZA TO DURBAN.		
	FROM GUBHUZA ON ROAD D1054 TO ITS JUNCTION WITH D924 BECOMING I WITH N2 (TOLL ROAD) ALONG THE N2 LEFT M4 (CHIEF ALBERT LUTHULI FRI INTO WARWICK AVENUE, LEFT INTO ETNA LANE AND PROCEED TO THE RA	EEWAY)	LEFT TO MOORE ROAD OFF RAMP, ALONG MOORE ROAD RIGHT
	RESTRICTION: RESTRICTED FROM PICKINGUP ON THE INRWARD JOURNEY DURBAN AND RESTRICTEDE FROM SETTING DOWN ON THE OUTWARD JOUINTERSECTION.		
12.12	2206LS22067A10052412 - ST WILLIAMS TO PORT SHEPSTONE		
	FROM APPROVED TAXI RANK IN ST WILLIAM TURN INTO D924, AND PROCEE INTO P68/2, INTO P3-1, INTO APPROVED TAXI RANK IN PORT SHEPSTONE. C		



LGKZNG43-2023-JAN

1)	Application Number: APP0149314	2)	Gazette Number: LGKZNG43-2023-JAN
3)	Applicant: GM QUMBISA	4)	Applicant Address:
	ID NO. 7210265537082 Association: BEKEZELA TAXI OWNERS ASSOCIATION		P.O BOX 5 PORT SHEPSTONE
			4150
5)	Existing Licence Holder: NOT APPLICABLE ID NO. NOT APPLICABLE	6)	Existing Licence Holder Address: NOT APPLICABLE
7)	Type of application: NEW OPERATING LICENCE	8)	Operating Licence Number: NOTAVAILABLE
9)	Vehicle Type: MINIBUS	10)	1 X 15 (SEATED) + 0 (STANDING)
11)	Region: UGU-OGWINI		
12.1	22067A22067A00052413 - ST FAITHS TO PORT SHEPSTONE		
	FROM APPROVED TAXI RANK IN ST FAITHS TURN INTO P68/1 AND INTO P68 PORT SHEPSTONE. OFFLOAD, LOAD AND RETURN ALONG THE FORWARD		
12.2	22067A22067A00052414 - ENQANQALA TO PORT SHEPSTONE		
	FROM APPROVED TAXI RANK IN ENQANQALA TURN INTO D921, PROCEED A ALONG P68/1, INTO P68/2. PROCEED ALONG P68/2, INTO P3-1 INTO APPROV ALONG THE FORWARD ROUTE IN REVERSE.	ALONG D 'ED TAXI	921 AND AT THE T-JUNCTION, TURN RIGHT INTO P68/1. PROCEED RANK IN PORT SHEPSTONE. OFFLOAD, LOAD AND RETURN
12.3	22067A22067A00052415 - EMVUZANA TO PORT SHEPSTONE		
	FROM APPROVED TAXI RANK IN EMVUZANA INTO A2366 AT THE T-JUNCTIO INTO P68/2. PROCEED ALONG INTO P68/2, INTO P3-1, INTO AN APPROVED THE FORWARD ROUTE IN REVERSE.		
12.4	22067A22067A00052417 - EMVUZANA TO PORT SHEPSTONE		
	FROM APPROVED TAXI RANK IN EMVUZANA INTO A2366 AT THE T-JUNCTIO INTO P68/2, PROCEED ALONG INTO P68/2, INTO P3-1, INTO AN APPROVED THE FORWARD ROUTE IN REVERSE.		
12.5	22067A22067A00052418 - NYAMANDE TO PORT SHEPSTONE		
	FROM APPROVED TAXI RANK IN NYAMANDE INTO D859, AT THE T-JUNCTION JUNCTION TURN RIGHT INTO P68/2, PROCEED ALONG P68/2, INTO P3-1 INTO RETURN ALONG FORWARD ROUTE IN REVERSE.		
12.6	22067A22067A00052419 - ST. FAITHS MISSION TO PORT SHEPSTONE		
	FROM APPROVED TAXI RANK IN ST. FAITHS MISSION TURN RIGHT INTO D9: INTO APPROVED TAXI RANK IN PORT SHEPSTONE. OFFLOAD, LOAD AND R		
12.7	22067A22067A00052420 - MAHLOMENYAMA TO PORT SHEPSTONE		
	FROM APPROVED TAXI RANK IN MAHLOMENYAMA INTO A2384 INTO, P68/2, LOAD AND RETURN ALONG THE FORWARD ROUTE IN REVERSE.	INTO P3	-1, INTO APPROVED TAXI RANK IN PORT SHEPSTONE. OFFLOAD,
12.8	22067A22067A00052421 - NQCAZOLO TO PORT SHEPSTONE		
	APPROVED TAXI RANK IN NQCAZOLO PROCEED ALONG D933 ROAD A2338 ALONG P68/1 INTO P68/2, INTO P3-1, INTO APPROVED TAXI RANK TAXI RANI ROUTE IN REVERSE.		
12.9	22067A22067A00052422 - EMABHELENI TO PORT SHEPSTONE		
	FROM APPROVED TAX RANK IN EMABHELENI PROCEED ALONG D923, INTO P68/2, INTO P3-1, INTO APPROVED TAXI RANK IN PORT SHEPSTONE. OFFLO		
12.10	22067A22067A00052423 - MAWULENI TO PORT SHEPSTONE		
	FROM MAWULENI TO PORT SHEPSTONE: FROM APPROVED TAXI RANK IN N THE T-JUNCTION, TURN RIGHT INTO P68/1, INTO P68/2. PROCEED ALONG F OFFLOAD, LOAD AND RETURN ALONG FORWARD ROUTE IN REVERSE.		
12.11	2206F12206LS10119263 - GUBHUZA TO DURBAN.		
	FROM GUBHUZA ON ROAD D1054 TO ITS JUNCTION WITH D924 BECOMING WITH N2 (TOLL ROAD) ALONG THE N2 LEFT M4 (CHIEF ALBERT LUTHULI FRINTO WARWICK AVENUE, LEFT INTO ETNA LANE AND PROCEED TO THE RA	EEWAY)	LEFT TO MOORE ROAD OFF RAMP, ALONG MOORE ROAD RIGHT
	RESTRICTION: RESTRICTED FROM PICKINGUP ON THE INRWARD JOURNEY DURBAN AND RESTRICTEDE FROM SETTING DOWN ON THE OUTWARD JOURNEY INTERSECTION.		
12.12	2206LS22067A10052412 - ST WILLIAMS TO PORT SHEPSTONE		
	FROM APPROVED TAXI RANK IN ST WILLIAM TURN INTO D924, AND PROCEI INTO P68/2, INTO P3-1, INTO APPROVED TAXI RANK IN PORT SHEPSTONE. (		



LGKZNG43-2023-JAN

1)	Application Number: APP0149318	2)	Gazette Number: LGKZNG43-2023-JAN	
3)	Applicant: S NGWABE ID NO. 8009096379089 Association: BEKEZELA TAXI OWNERS ASSOCIATION	4)	Applicant Address: P.O BOX46559 DWESHULA 4247	
5)	Existing Licence Holder: NOT APPLICABLE ID NO. NOT APPLICABLE	6)	Existing Licence Holder Address: NOT APPLICABLE	
7)	Type of application: NEW OPERATING LICENCE	8)	Operating Licence Number: NOTAVAILABLE	
9)	Vehicle Type: MINIBUS	10)	1 X 15 (SEATED) + 0 (STANDING)	
11)	Region: UGU-OGWINI			
12.1	22067A22067A00052413 - ST FAITHS TO PORT SHEPSTONE			
	FROM APPROVED TAXI RANK IN ST FAITHS TURN INTO P68/1 AND INTO P68, PORT SHEPSTONE. OFFLOAD, LOAD AND RETURN ALONG THE FORWARD I			
12.2	22067A22067A00052414 - ENQANQALA TO PORT SHEPSTONE			
	FROM APPROVED TAXI RANK IN ENQANQALA TURN INTO D921, PROCEED A ALONG P68/1, INTO P68/2. PROCEED ALONG P68/2, INTO P3-1 INTO APPROV ALONG THE FORWARD ROUTE IN REVERSE.			
12.3	22067A22067A00052415 - EMVUZANA TO PORT SHEPSTONE			
	FROM APPROVED TAXI RANK IN EMVUZANA INTO A2366 AT THE T-JUNCTIOI INTO P68/2. PROCEED ALONG INTO P68/2, INTO P3-1, INTO AN APPROVED THE FORWARD ROUTE IN REVERSE.			
12.4	22067A22067A00052417 - EMVUZANA TO PORT SHEPSTONE			
	FROM APPROVED TAXI RANK IN EMVUZANA INTO A2366 AT THE T-JUNCTIOI INTO P68/2, PROCEED ALONG INTO P68/2, INTO P3-1, INTO AN APPROVED TO THE FORWARD ROUTE IN REVERSE.			
12.5	22067A22067A00052418 - NYAMANDE TO PORT SHEPSTONE			
	FROM APPROVED TAXI RANK IN NYAMANDE INTO D859, AT THE T-JUNCTION JUNCTION TURN RIGHT INTO P68/2, PROCEED ALONG P68/2, INTO P3-1 INTO RETURN ALONG FORWARD ROUTE IN REVERSE.			
12.6	22067A22067A00052419 - ST. FAITHS MISSION TO PORT SHEPSTONE			
	FROM APPROVED TAXI RANK IN ST. FAITHS MISSION TURN RIGHT INTO D92 INTO APPROVED TAXI RANK IN PORT SHEPSTONE. OFFLOAD, LOAD AND R			
12.7	22067A22067A00052420 - MAHLOMENYAMA TO PORT SHEPSTONE			
	FROM APPROVED TAXI RANK IN MAHLOMENYAMA INTO A2384 INTO, P68/2, LOAD AND RETURN ALONG THE FORWARD ROUTE IN REVERSE.	NTO P3-	1, INTO APPROVED TAXI RANK IN PORT SHEPSTONE. OFFLOAD,	
12.8	22067A22067A00052421 - NQCAZOLO TO PORT SHEPSTONE			
	APPROVED TAXI RANK IN NQCAZOLO PROCEED ALONG D933 ROAD A2338 F ALONG P68/1 INTO P68/2, INTO P3-1, INTO APPROVED TAXI RANK TAXI RANK ROUTE IN REVERSE.			
12.9	22067A22067A00052422 - EMABHELENI TO PORT SHEPSTONE			
	FROM APPROVED TAX RANK IN EMABHELENI PROCEED ALONG D923, INTO P68/2, INTO P3-1, INTO APPROVED TAXI RANK IN PORT SHEPSTONE. OFFLO			
12.10	22067A22067A00052423 - MAWULENI TO PORT SHEPSTONE			
	FROM MAWULENI TO PORT SHEPSTONE: FROM APPROVED TAXI RANK IN MAWULENI, INTO D859. PROCEED ALONG D859 AND PASS DWESHULU, AT THE T-JUNCTION, TURN RIGHT INTO P68/1, INTO P68/2. PROCEED ALONG P68/2 INTO P3-1, INTO APPROVED TAXI RANK IN PORT SHEPSTONE. OFFLOAD, LOAD AND RETURN ALONG FORWARD ROUTE IN REVERSE.			
12.11	2206F12206LS10119263 - GUBHUZA TO DURBAN.			
	FROM GUBHUZA ON ROAD D1054 TO ITS JUNCTION WITH D924 BECOMING I WITH N2 (TOLL ROAD) ALONG THE N2 LEFT M4 (CHIEF ALBERT LUTHULI FRE INTO WARWICK AVENUE, LEFT INTO ETNA LANE AND PROCEED TO THE RAI	EWAY)	LEFT TO MOORE ROAD OFF RAMP, ALONG MOORE ROAD RIGHT	
	RESTRICTION: RESTRICTED FROM PICKINGUP ON THE INRWARD JOURNEY DURBAN AND RESTRICTEDE FROM SETTING DOWN ON THE OUTWARD JOU INTERSECTION.			
12.12	2206LS22067A10052412 - ST WILLIAMS TO PORT SHEPSTONE			
	FROM APPROVED TAXI RANK IN ST WILLIAM TURN INTO D924, AND PROCEED INTO D923. PROCEED ALONG D923 INTO P68/1. PROCEED ALONG P68/1 INTO P68/2, INTO P3-1, INTO APPROVED TAXI RANK IN PORT SHEPSTONE. OFFLOAD, LOAD AND RETURN ALONG THE FORWARD ROUTE IN REVERSE			



LGKZNG43-2023-JAN

4		Transport  Province of KwaZulu-Natal		REGION: ALL	
1)	Application Num	ber: APP0149320	2)	Gazette Number: LGKZNG43-2023-JAN	
3)	Applicant: BS NO ID NO. 64032952 Association: NQ		4)	Applicant Address: P O BOX 436 NQUTHU	
5)	Existing Licence ID NO. NOT APP	Holder: NOT APPLICABLE LICABLE	6)	3135 Existing Licence Holder Address: NOT APPLICABLE	
7) 9)	Type of applicati	on: NEW OPERATING LICENCE	8) 10)	Operating Licence Number: NOTAVAILABLE 1 X 15 (SEATED) + 0 (STANDING)	
11)	Region: UMZINY		10)	TX 13 (GENTED) + 0 (GTANDING)	
12.1	2207GY2207BP10	0047658 - NQUTHU TO DUNDEE			
		TAXI RANK, INTO P36/2 INTO R68, LEFT INTO R33 ITHU ALONG THE FORWARD ROUTE IN REVERS		REET, RIGHT INTO SMITH STREET INTO DUNDEE TAXI RANK AND	
12.2	FROM NQUTHU 1	0047664 - NQUTU TO QHUDENI FAXI RANK INTO AND ALONG R68 AND AND TUR VARD ROUTE IN REVERSE.	N RIGHT INTO P16/3	B TO P32 KWABALOYI QHUDENI AND RETURN TO NQUTHU WITH	
12.3		0047665 - SIBONGILE TO NQUTU E ALONG L1993 INTO R68 AND PROCEED INTO N	IQUTHU TAXI RANK	AND RETURN.	
12.4	2207GY2207GY00	0047666 - MABULULWANE TO NQUTU WANE SUB TAXI RANK INTO AND ALONG D1297 I			
12.5			GHT INTO P54 AND	PROCEED TO NQUTHU TAXI RANK AND RETURN ALONG THE	
12.6			ΓΟ R68 AND PROCE	ED TO NQUTHU TAXI RANK AND RETURN ALONG THE FORWARD	
12.7		0047674 - SILUTSHANA TO NQUTU NA SUB RANK INTO AND ALONG R68 TO NQUTH	U TAXI RANK AND F	RETURN ALONG THE FORWARD ROUTE IN RESERVE	
12.8		0047675 - HLATHI DAM TO NQUTU AM SUB RANK INTO AND ALONG R68 TO NQUTHU	J TAXI RANK AND R	ETURN ALONG THE FORWARD ROUTE IN RESERVE.	
12.9			T INTO R68 AND PR	OCEED TO NQUTHU TAXI RANK AND RETURN ALONG THE	
12.10			TO R68 AND PROCE	EED TO NQUTHU TAXI RANK AND RETURN ALONG THE FORWARD	
12.11		0050375 - MABULULWANE TO NQUTU WANE SUB TAXI RANK INTO AND ALONG D1297 I	NTO R68 AND PROG	CEED TO NQUTHU TAXI RANK AND RETURN.	
12.12		0050409 - HLAZAKAZI TO NQUTHO ZI SUB TAXI RANK INTO AND ALONG D1362, INTO	R68 AND PROCEE	D TO NQUTHU TAXI RANK AND RETURN.	
12.13		0050410 - MBOKODWENI TO NQUTU VE TO NQUTHU INTO AND ALONG L1992, INTO R	68 PROCEED TO NO	QUTHU TAXI RANK AND RETURN.	
12.14		0050411 - GRACE SUB TO NQUTU JB RANK INTO AND ALONG P53 TO NQUTHU TAX	I RANK AND RETUR	RN.	
12.15		0050412 - GRACE SUB TO NZIMANDE JB RANK, INTO AND ALONG P54, INTO R34, RIGH	T INTO P251 AND P	ROCEED TO NZIMANDE MINE AND RETURN.	
12.16		0050413 - GRACE SUB TO NZIMANDE JB RANK, INTO AND ALONG P54, INTO R34, RIGH	T INTO P251 AND P	ROCEED TO NZIMANDE MINE AND RETURN.	
12.17		0050414 - GRACE SUB TO MONDLO JB RANK TO MONDLO ALONG P411 AND RETURN	١.		
12.18	FROM GRACE SU	0050415 - GRACE SUB TO DUNDEE JB RANK TO DUNDEE, INTO AND ALONG P54, LEI HE DUNDEE TAXI RANK AND RETURN.	FT INTO AND ALONG	G P34-2, INTO P33 INTO VICTORIA STREET, RIGHT INTO SMITH	
12.19	FROM GRACE SU	2207GY2207GY00050416 - GRACE SUB TO VRYHEID FROM GRACE SUB RANK TO VRYHEID, INTO AND ALONG P54, RIGHT INTO AND ALONG P34-2, INTO KERK -CHURCH STREET, TO THE VRYHEID TAXI RANK AND RETURN.			
12.20	FROM GRACE SU	2207GY2207GY00050417 - GRACE SUB TO KINGSLEY FROM GRACE SUB RANK TO KINGSLEY, INTO AND ALONG P54 TO BLOODRIVER, LEFT INTO P34-2, INTO P33, LEFT INTO KINGSLEY, INTO AN APPROVED TAXI RANK AND RETURN.			
12.21		0050418 - GRACE SUB TO UTRECHT JB TAXI RANK, INTO AND ALONG P54, INTO R34 (	(P41), AND PROCEE	D TO UTRECHT, LEFT INTO UTRECHT TAXI RANK AND RETURN.	
12.22	FROM NQUTHU 1	047659 - NQUTU TO NONDWENI FAXI RANK TO NONDWENI TAXI RANK ALONG MA G DOWN PASSENGERS EN ROUTE.	AIN ROAD (P36-2 AN	D RETURN ALONG THE FORWARD ROUTE IN REVERSE.(PICKING	
12.23	2207GY2207J510 FROM NQUTHU 1	2207GY2207J510047669 - NQUTHU TO EMONDLO FROM NQUTHU TO EMONDLO TAXI RANK ALONG P54,TURN OFF AT MASONDO CROSSING WHICH BECOMES R9 PICKING UP AND DROPPING OFF EN ROUTE AND RETURN ALONG THE FORWARD ROUTE IN REVERSE.			
12.24	FROM NONDWEN	ED INTO AND ALONG EAST STREET, LEFT INTO (		IDLO - VRYHEID ROAD CROSSING WHICH IS R17, TURN LEFT INTO ND TURN LEFT INTO VRYHEID TAXI RANK AND RETURN ALONG	



LGKZNG43-2023-JAN

1)	Application Number: APP0149322	2)	Gazette Number: LGKZNG43-2023-JAN	
3)	Applicant: ME SHONGWE ID NO. 7205075833085 Association: NQUTHU DISTRICT PIONEERS TAXI ASSOC.	4)	Applicant Address: P O BOX 2115 NQUTHU	
			KWAZULU NATAL 3135	
5)	Existing Licence Holder: NOT APPLICABLE ID NO. NOT APPLICABLE	6)	Existing Licence Holder Address: NOT APPLICABLE	
7)	Type of application: NEW OPERATING LICENCE	8)	Operating Licence Number: NOTAVAILABLE	
9)	Vehicle Type: MINIBUS	10)	1 X 15 (SEATED) + 0 (STANDING)	
11)	Region: UMZINYATHI			
12.1	2207GY2207BP10047658 - NQUTHU TO DUNDEE			
	FROM NQUTHU TAXI RANK, INTO P36/2 INTO R68, LEFT INTO R33 INTO VICT RETURN TO NQUTHU ALONG THE FORWARD ROUTE IN REVERSE.	TORIA ST	REET, RIGHT INTO SMITH STREET INTO DUNDEE TAXI RANK AND	
12.2	2207GY2207GY00047664 - NQUTU TO QHUDENI FROM NQUTHU TAXI RANK INTO AND ALONG R68 AND AND TURN RIGHT IN ALONG THE FOWARD ROUTE IN REVERSE.	NTO P16/	3 TO P32 KWABALOYI QHUDENI AND RETURN TO NQUTHU WITH	
12.3	2207GY2207GY00047665 - SIBONGILE TO NQUTU FROM SIBONGILE ALONG L1993 INTO R68 AND PROCEED INTO NQUTHU TA	AXI RANK	AND RETURN.	
12.4	2207GY2207GY00047666 - MABULULWANE TO NQUTU FROM MABULULWANE SUB TAXI RANK INTO AND ALONG D1297 INTO R68 A	AND PRO	CEED TO NQUTHU TAXI RANK AND RETURN.	
12.5	2207GY2207GY00047672 - ZICOLE TO NQUTU FROM KWAMBATHA TRADING STORE INTO AND ALONG D1347,RIGHT INTO FORWARD ROUTE IN REVERSE.	P54 AND	PROCEED TO NQUTHU TAXI RANK AND RETURN ALONG THE	
12.6	2207GY2207GY00047673 - ST. AUGUSTINE TO NQUTU FROM AUGUSTINE'S SCHOOL INTO AND ALONG D1361,RIGHT INTO R68 AN ROUTE IN RESERVE.	D PROC	EED TO NQUTHU TAXI RANK AND RETURN ALONG THE FORWARD	
12.7	2207GY2207GY00047674 - SILUTSHANA TO NQUTU FROM SILUTSHANA SUB RANK INTO AND ALONG R68 TO NQUTHU TAXI RAI	NK AND	RETURN ALONG THE FORWARD ROUTE IN RESERVE	
12.8	2207GY2207GY00047675 - HLATHI DAM TO NQUTU FROM HLATHI DAM SUB RANK INTO AND ALONG R68 TO NQUTHU TAXI RAN	NK AND F	RETURN ALONG THE FORWARD ROUTE IN RESERVE.	
12.9	2207GY2207GY00047676 - ISANDLWANA TO NQUTHU FROM ISANDLWANA SUB RANK INTO AND ALONG P58,TURN LEFT INTO R68 FORWARD ROUTE IN REVERSE.	8 AND PF	ROCEED TO NQUTHU TAXI RANK AND RETURN ALONG THE	
12.10	2207GY2207GY00047678 - NCEPHENI TO NQUTU FROM NCEPHENI SUB TAXI RANK INTO AND ALONG P58,TURN INTO R68 AN ROUTE IN RESERVE.	ND PROC	EED TO NQUTHU TAXI RANK AND RETURN ALONG THE FORWARD	
12.11	2207GY2207GY00050375 - MABULULWANE TO NQUTU FROM MABULULWANE SUB TAXI RANK INTO AND ALONG D1297 INTO R68 A	AND PRO	CEED TO NQUTHU TAXI RANK AND RETURN.	
12.12	2207GY2207GY00050409 - HLAZAKAZI TO NQUTHO FROM HLAZAKAZI SUB TAXI RANK INTO AND ALONG D1362, INTO R68 AND	PROCEE	D TO NQUTHU TAXI RANK AND RETURN.	
12.13	2207GY2207GY00050410 - MBOKODWENI TO NQUTU FROM MBOKODWE TO NQUTHU INTO AND ALONG L1992, INTO R68 PROCE	ED TO N	QUTHU TAXI RANK AND RETURN.	
12.14	2207GY2207GY00050411 - GRACE SUB TO NQUTU FROM GRACE SUB RANK INTO AND ALONG P53 TO NQUTHU TAXI RANK AN	ID RETU	RN.	
12.15	2207GY2207GY00050412 - GRACE SUB TO NZIMANDE FROM GRACE SUB RANK, INTO AND ALONG P54, INTO R34, RIGHT INTO P2:	51 AND F	PROCEED TO NZIMANDE MINE AND RETURN.	
12.16	2207GY2207GY00050413 - GRACE SUB TO NZIMANDE FROM GRACE SUB RANK, INTO AND ALONG P54, INTO R34, RIGHT INTO P2:	51 AND F	PROCEED TO NZIMANDE MINE AND RETURN.	
12.17	2207GY2207GY00050414 - GRACE SUB TO MONDLO FROM GRACE SUB RANK TO MONDLO ALONG P411 AND RETURN.			
12.18	2207GY2207GY00050415 - GRACE SUB TO DUNDEE FROM GRACE SUB RANK TO DUNDEE, INTO AND ALONG P54, LEFT INTO AI STREET, INTO THE DUNDEE TAXI RANK AND RETURN.	ND ALON	IG P34-2, INTO P33 INTO VICTORIA STREET, RIGHT INTO SMITH	
12.19	2207GY2207GY00050416 - GRACE SUB TO VRYHEID FROM GRACE SUB RANK TO VRYHEID, INTO AND ALONG P54, RIGHT INTO RANK AND RETURN,	AND ALC	ONG P34-2, INTO KERK -CHURCH STREET, TO THE VRYHEID TAXI	
12.20	2207GY2207GY00050417 - GRACE SUB TO KINGSLEY FROM GRACE SUB RANK TO KINGSLEY, INTO AND ALONG P54 TO BLOODRIVER, LEFT INTO P34-2, INTO P33, LEFT INTO KINGSLEY, INTO AN APPROVED TAXI RANK AND RETURN.			
12.21	2207GY2207GY00050418 - GRACE SUB TO UTRECHT FROM GRACE SUB TAXI RANK, INTO AND ALONG P54, INTO R34 (P41), AND	PROCEE	ED TO UTRECHT, LEFT INTO UTRECHT TAXI RANK AND RETURN.	
12.22	2207GY2207J510047659 - NQUTU TO NONDWENI FROM NQUTHU TAXI RANK TO NONDWENI TAXI RANK ALONG MAIN ROAD ( UP AND SETTING DOWN PASSENGERS EN ROUTE.	(P36-2 AN	ND RETURN ALONG THE FORWARD ROUTE IN REVERSE.(PICKING	
12.23	2207GY2207J510047669 - NQUTHU TO EMONDLO FROM NQUTHU TO EMONDLO TAXI RANK ALONG P54,TURN OFF AT MASON ROUTE AND RETURN ALONG THE FORWARD ROUTE IN REVERSE.	NDO CRO	DSSING WHICH BECOMES R9 PICKING UP AND DROPPING OFF EN	
12.24	2207J52207J500047660 - NONDWENI TO VRYHEID FROM NONDWENI INTO ALONG P63-2,LEFT INTO R48(P59-4) AND PROCEEL R34 AND PROCEED INTO AND ALONG EAST STREET,LEFT INTO CHURCH S FORWARD ROUTE IN RESERVE.			



LGKZNG43-2023-JAN

1)	Application Number: APP0149323	2)	Gazette Number: LGKZNG43-2023-JAN
3)	Applicant: SI MAZIBUKO	4)	Applicant Address:
	ID NO. 6509305377081 Association: NQUTHU DISTRICT PIONEERS TAXI ASSOC.		P O BOX 436 NQUTHU
			3135
5)	Existing Licence Holder: NOT APPLICABLE ID NO. NOT APPLICABLE	6)	Existing Licence Holder Address: NOT APPLICABLE
7)	Type of application: NEW OPERATING LICENCE	8)	Operating Licence Number: NOTAVAILABLE
9)	Vehicle Type: MINIBUS	10)	1 X 15 (SEATED) + 0 (STANDING)
11)	Region: UMZINYATHI		
12.1	2207GY2207BP10047658 - NQUTHU TO DUNDEE		
	FROM NQUTHU TAXI RANK, INTO P36/2 INTO R68, LEFT INTO R33 INTO VICT RETURN TO NQUTHU ALONG THE FORWARD ROUTE IN REVERSE.	ORIA ST	REET, RIGHT INTO SMITH STREET INTO DUNDEE TAXI RANK AND
12.2	2207GY2207GY00047664 - NQUTU TO QHUDENI FROM NQUTHU TAXI RANK INTO AND ALONG R68 AND AND TURN RIGHT IN ALONG THE FOWARD ROUTE IN REVERSE.	ITO P16/	3 TO P32 KWABALOYI QHUDENI AND RETURN TO NQUTHU WITH
12.3	2207GY2207GY00047665 - SIBONGILE TO NQUTU FROM SIBONGILE ALONG L1993 INTO R68 AND PROCEED INTO NQUTHU TA	XI RANK	AND RETURN.
12.4	2207GY2207GY00047666 - MABULULWANE TO NQUTU FROM MABULULWANE SUB TAXI RANK INTO AND ALONG D1297 INTO R68 A	ND PRO	CEED TO NQUTHU TAXI RANK AND RETURN.
12.5	2207GY2207GY00047672 - ZICOLE TO NQUTU FROM KWAMBATHA TRADING STORE INTO AND ALONG D1347,RIGHT INTO FORWARD ROUTE IN REVERSE.	P54 AND	PROCEED TO NQUTHU TAXI RANK AND RETURN ALONG THE
12.6	2207GY2207GY00047673 - ST. AUGUSTINE TO NQUTU FROM AUGUSTINE'S SCHOOL INTO AND ALONG D1361,RIGHT INTO R68 AND ROUTE IN RESERVE.	D PROCE	EED TO NQUTHU TAXI RANK AND RETURN ALONG THE FORWARD
12.7	2207GY2207GY00047674 - SILUTSHANA TO NQUTU FROM SILUTSHANA SUB RANK INTO AND ALONG R68 TO NQUTHU TAXI RAN	NK AND F	RETURN ALONG THE FORWARD ROUTE IN RESERVE
12.8	2207GY2207GY00047675 - HLATHI DAM TO NQUTU FROM HLATHI DAM SUB RANK INTO AND ALONG R68 TO NQUTHU TAXI RAN	IK AND F	EETURN ALONG THE FORWARD ROUTE IN RESERVE.
12.9	2207GY2207GY00047676 - ISANDLWANA TO NQUTHU FROM ISANDLWANA SUB RANK INTO AND ALONG P58,TURN LEFT INTO R68 FORWARD ROUTE IN REVERSE.	AND PR	OCEED TO NQUTHU TAXI RANK AND RETURN ALONG THE
12.10	2207GY2207GY00047678 - NCEPHENI TO NQUTU FROM NCEPHENI SUB TAXI RANK INTO AND ALONG P58,TURN INTO R68 AN ROUTE IN RESERVE.	D PROC	EED TO NQUTHU TAXI RANK AND RETURN ALONG THE FORWARD
12.11	2207GY2207GY00050375 - MABULULWANE TO NQUTU FROM MABULULWANE SUB TAXI RANK INTO AND ALONG D1297 INTO R68 A	ND PRO	CEED TO NQUTHU TAXI RANK AND RETURN.
12.12	2207GY2207GY00050409 - HLAZAKAZI TO NQUTHO FROM HLAZAKAZI SUB TAXI RANK INTO AND ALONG D1362, INTO R68 AND F	PROCEE	D TO NQUTHU TAXI RANK AND RETURN.
12.13	2207GY2207GY00050410 - MBOKODWENI TO NQUTU FROM MBOKODWE TO NQUTHU INTO AND ALONG L1992, INTO R68 PROCEE	ED TO N	QUTHU TAXI RANK AND RETURN.
12.14	2207GY2207GY00050411 - GRACE SUB TO NQUTU FROM GRACE SUB RANK INTO AND ALONG P53 TO NQUTHU TAXI RANK ANI	D RETU	RN.
12.15	2207GY2207GY00050412 - GRACE SUB TO NZIMANDE FROM GRACE SUB RANK, INTO AND ALONG P54, INTO R34, RIGHT INTO P25	1 AND P	ROCEED TO NZIMANDE MINE AND RETURN.
12.16	2207GY2207GY00050413 - GRACE SUB TO NZIMANDE FROM GRACE SUB RANK, INTO AND ALONG P54, INTO R34, RIGHT INTO P25	1 AND P	ROCEED TO NZIMANDE MINE AND RETURN.
12.17	2207GY2207GY00050414 - GRACE SUB TO MONDLO FROM GRACE SUB RANK TO MONDLO ALONG P411 AND RETURN.		
12.18	2207GY2207GY00050415 - GRACE SUB TO DUNDEE FROM GRACE SUB RANK TO DUNDEE, INTO AND ALONG P54, LEFT INTO AN STREET, INTO THE DUNDEE TAXI RANK AND RETURN.	ID ALON	G P34-2, INTO P33 INTO VICTORIA STREET, RIGHT INTO SMITH
12.19	2207GY2207GY00050416 - GRACE SUB TO VRYHEID FROM GRACE SUB RANK TO VRYHEID, INTO AND ALONG P54, RIGHT INTO A RANK AND RETURN,	AND ALC	NG P34-2, INTO KERK -CHURCH STREET, TO THE VRYHEID TAXI
12.20	2207GY2207GY00050417 - GRACE SUB TO KINGSLEY FROM GRACE SUB RANK TO KINGSLEY, INTO AND ALONG P54 TO BLOODRIVER, LEFT INTO P34-2, INTO P33, LEFT INTO KINGSLEY, INTO AN APPROVED TAXI RANK AND RETURN.		
12.21	2207GY2207GY00050418 - GRACE SUB TO UTRECHT FROM GRACE SUB TAXI RANK, INTO AND ALONG P54, INTO R34 (P41), AND	PROCEE	D TO UTRECHT, LEFT INTO UTRECHT TAXI RANK AND RETURN.
12.22	2207GY2207J510047659 - NQUTU TO NONDWENI FROM NQUTHU TAXI RANK TO NONDWENI TAXI RANK ALONG MAIN ROAD (I UP AND SETTING DOWN PASSENGERS EN ROUTE.	P36-2 AN	ID RETURN ALONG THE FORWARD ROUTE IN REVERSE.(PICKING
12.23	2207GY2207J510047669 - NQUTHU TO EMONDLO FROM NQUTHU TO EMONDLO TAXI RANK ALONG P54,TURN OFF AT MASON ROUTE AND RETURN ALONG THE FORWARD ROUTE IN REVERSE.	IDO CRC	SSING WHICH BECOMES R9 PICKING UP AND DROPPING OFF EN
12.24	2207J52207J500047660 - NONDWENI TO VRYHEID FROM NONDWENI INTO ALONG P63-2,LEFT INTO R48(P59-4) AND PROCEED R34 AND PROCEED INTO AND ALONG EAST STREET,LEFT INTO CHURCH STFORWARD ROUTE IN RESERVE.		



LGKZNG43-2023-JAN

1)	Application Number: APP0149324	2)	Gazette Number: LGKZNG43-2023-JAN	
'	Applicant: BR KHUMALO ID NO. 4905275497085	4)	Applicant Address: PO BOX436	
	Association: NQUTHU DISTRICT PIONEERS TAXI ASSOC.		NQUTHU KWAZULU-NATAL	
	Existing Licence Holder: NOT APPLICABLE	6)	3135 Existing Licence Holder Address:	
	ID NO. NOT APPLICABLE		NOT APPLICABLE	
7)	Type of application: NEW OPERATING LICENCE	8)	Operating Licence Number: NOTAVAILABLE	
'	Vehicle Type: MINIBUS	10)	1 X 15 (SEATED) + 0 (STANDING)	
<u> </u>	Region: UMZINYATHI			
12.1	2207GY2207BP10047658 - NQUTHU TO DUNDEE FROM NQUTHU TAXI RANK, INTO P36/2 INTO R68, LEFT INTO R33 INTO VIC	TORIA ST	REET, RIGHT INTO SMITH STREET INTO DUNDEE TAXI RANK AND	
12.2	RETURN TO NQUTHU ALONG THE FORWARD ROUTE IN REVERSE.  2207GY2207GY00047664 - NQUTU TO QHUDENI FROM NQUTHU TAXI RANK INTO AND ALONG R68 AND AND TURN RIGHT I	NTO P16/	3 TO P32 KWABALOYI QHUDENI AND RETURN TO NQUTHU WITH	
12.3	ALONG THE FOWARD ROUTE IN REVERSE.  2207GY2207GY00047665 - SIBONGILE TO NOUTU  FOOM COLONIAL ROUTE AND PROCESS INTO NOUTULE THE NOUTULE TO NOUT	AVI DANIK	AND DETUDIN	
12.4	FROM SIBONGILE ALONG L1993 INTO R68 AND PROCEED INTO NQUTHU TA 2207GY2207GY00047666 - MABULULWANE TO NQUTU FROM MABULULWANE SUB TAXI RANK INTO AND ALONG D1297 INTO R68 A			
12.5	2207GY2207GY00047672 - ZICOLE TO NQUTU FROM KWAMBATHA TRADING STORE INTO AND ALONG D1347,RIGHT INTO			
12.6	FORWARD ROUTE IN REVERSE.  2207GY2207GY00047673 - ST. AUGUSTINE TO NQUTU FROM AUGUSTINE'S SCHOOL INTO AND ALONG D1361,RIGHT INTO R68 AN	ID PROCE	EED TO NQUTHU TAXI RANK AND RETURN ALONG THE FORWARD	
12.7	ROUTE IN RESERVE.  2207GY2207GY00047674 - SILUTSHANA TO NQUTU FROM SILUTSHANA SUB RANK INTO AND ALONG R68 TO NQUTHU TAXI RA	NK AND F	RETURN ALONG THE FORWARD ROUTE IN RESERVE	
12.8	2207GY2207GY00047675 - HLATHI DAM TO NQUTU FROM HLATHI DAM SUB RANK INTO AND ALONG R68 TO NQUTHU TAXI RA			
12.9	2207GY2207GY00047676 - ISANDLWANA TO NQUTHU FROM ISANDLWANA SUB RANK INTO AND ALONG P58,TURN LEFT INTO R6 FORWARD ROUTE IN REVERSE.	8 AND PR	OCEED TO NQUTHU TAXI RANK AND RETURN ALONG THE	
12.10	2207GY2207GY00047678 - NCEPHENI TO NQUTU FROM NCEPHENI SUB TAXI RANK INTO AND ALONG P58,TURN INTO R68 AI ROUTE IN RESERVE.	ND PROC	EED TO NQUTHU TAXI RANK AND RETURN ALONG THE FORWARD	
12.11	2207GY2207GY00050375 - MABULULWANE TO NQUTU FROM MABULULWANE SUB TAXI RANK INTO AND ALONG D1297 INTO R68 A	AND PRO	CEED TO NQUTHU TAXI RANK AND RETURN.	
12.12	2207GY2207GY00050409 - HLAZAKAZI TO NQUTHO FROM HLAZAKAZI SUB TAXI RANK INTO AND ALONG D1362, INTO R68 AND	PROCEE	D TO NQUTHU TAXI RANK AND RETURN.	
12.13	2207GY2207GY00050410 - MBOKODWENI TO NQUTU FROM MBOKODWE TO NQUTHU INTO AND ALONG L1992, INTO R68 PROCE	ED TO NO	QUTHU TAXI RANK AND RETURN.	
12.14	2207GY2207GY00050411 - GRACE SUB TO NQUTU FROM GRACE SUB RANK INTO AND ALONG P53 TO NQUTHU TAXI RANK AN	ND RETU	RN.	
12.15	2207GY2207GY00050412 - GRACE SUB TO NZIMANDE FROM GRACE SUB RANK, INTO AND ALONG P54, INTO R34, RIGHT INTO P2	51 AND P	ROCEED TO NZIMANDE MINE AND RETURN.	
12.16	2207GY2207GY00050413 - GRACE SUB TO NZIMANDE FROM GRACE SUB RANK, INTO AND ALONG P54, INTO R34, RIGHT INTO P2	51 AND P	ROCEED TO NZIMANDE MINE AND RETURN.	
12.17	2207GY2207GY00050414 - GRACE SUB TO MONDLO FROM GRACE SUB RANK TO MONDLO ALONG P411 AND RETURN.			
12.18	2207GY2207GY00050415 - GRACE SUB TO DUNDEE FROM GRACE SUB RANK TO DUNDEE, INTO AND ALONG P54, LEFT INTO A STREET, INTO THE DUNDEE TAXI RANK AND RETURN.	ND ALON	G P34-2, INTO P33 INTO VICTORIA STREET, RIGHT INTO SMITH	
12.19	2207GY2207GY00050416 - GRACE SUB TO VRYHEID FROM GRACE SUB RANK TO VRYHEID, INTO AND ALONG P54, RIGHT INTO RANK AND RETURN,	AND ALC	ING P34-2, INTO KERK -CHURCH STREET, TO THE VRYHEID TAXI	
12.20	2207GY2207GY00050417 - GRACE SUB TO KINGSLEY FROM GRACE SUB RANK TO KINGSLEY, INTO AND ALONG P54 TO BLOODRIVER, LEFT INTO P34-2, INTO P33, LEFT INTO KINGSLEY, INTO AN APPROVED TAXI RANK AND RETURN.			
12.21	2207GY2207GY00050418 - GRACE SUB TO UTRECHT FROM GRACE SUB TAXI RANK, INTO AND ALONG P54, INTO R34 (P41), AND	PROCEE	ED TO UTRECHT, LEFT INTO UTRECHT TAXI RANK AND RETURN.	
12.22	2207GY2207J510047659 - NQUTU TO NONDWENI FROM NQUTHU TAXI RANK TO NONDWENI TAXI RANK ALONG MAIN ROAD UP AND SETTING DOWN PASSENGERS EN ROUTE.	(P36-2 AN	ID RETURN ALONG THE FORWARD ROUTE IN REVERSE.(PICKING	
12.23	2207GY2207J510047669 - NQUTHU TO EMONDLO FROM NQUTHU TO EMONDLO TAXI RANK ALONG P54,TURN OFF AT MASO ROUTE AND RETURN ALONG THE FORWARD ROUTE IN REVERSE.	NDO CRO	SSING WHICH BECOMES R9 PICKING UP AND DROPPING OFF EN	
12.24	2207J52207J500047660 - NONDWENI TO VRYHEID FROM NONDWENI INTO ALONG P63-2,LEFT INTO R48(P59-4) AND PROCEED TO MONDLO - VRYHEID ROAD CROSSING WHICH IS R17, TURN LEFT INTO R34 AND PROCEED INTO AND ALONG EAST STREET,LEFT INTO CHURCH STREET AND TURN LEFT INTO VRYHEID TAXI RANK AND RETURN ALONG FORWARD ROUTE IN RESERVE.			



LGKZNG43-2023-JAN

1)	Application Number: APP0149328	2)	Gazette Number: LGKZNG43-2023-JAN
3)	Applicant: TV NDLOVU ID NO. 4801015543082 Association: NQUTHU DISTRICT PIONEERS TAXI ASSOC.	4)	Applicant Address: PO BOX436 NQUTHU KWAZULU-NATAL
5)	Existing Licence Holder: NOT APPLICABLE ID NO. NOT APPLICABLE	6)	3135 Existing Licence Holder Address: NOT APPLICABLE
7)	Type of application: NEW OPERATING LICENCE	8)	Operating Licence Number: NOTAVAILABLE
9)	Vehicle Type: MINIBUS	10)	1 X 15 (SEATED) + 0 (STANDING)
11)	Region: UMZINYATHI		
12.1	2207GY2207BP10047658 - NQUTHU TO DUNDEE		
	FROM NQUTHU TAXI RANK, INTO P36/2 INTO R68, LEFT INTO R33 INTO VICT RETURN TO NQUTHU ALONG THE FORWARD ROUTE IN REVERSE.	ORIA ST	REET, RIGHT INTO SMITH STREET INTO DUNDEE TAXI RANK AND
12.2	2207GY2207GY00047664 - NQUTU TO QHUDENI FROM NQUTHU TAXI RANK INTO AND ALONG R68 AND AND TURN RIGHT IN ALONG THE FOWARD ROUTE IN REVERSE.	NTO P16/	3 TO P32 KWABALOYI QHUDENI AND RETURN TO NQUTHU WITH
12.3	2207GY2207GY00047665 - SIBONGILE TO NQUTU FROM SIBONGILE ALONG L1993 INTO R68 AND PROCEED INTO NQUTHU TA	XI RANK	AND RETURN.
12.4	2207GY2207GY00047666 - MABULULWANE TO NQUTU FROM MABULULWANE SUB TAXI RANK INTO AND ALONG D1297 INTO R68 A	ND PRO	CEED TO NQUTHU TAXI RANK AND RETURN.
12.5	2207GY2207GY00047672 - ZICOLE TO NQUTU FROM KWAMBATHA TRADING STORE INTO AND ALONG D1347,RIGHT INTO FORWARD ROUTE IN REVERSE.	P54 AND	PROCEED TO NQUTHU TAXI RANK AND RETURN ALONG THE
12.6	2207GY2207GY00047673 - ST. AUGUSTINE TO NQUTU FROM AUGUSTINE'S SCHOOL INTO AND ALONG D1361,RIGHT INTO R68 AN ROUTE IN RESERVE.	D PROCE	EED TO NQUTHU TAXI RANK AND RETURN ALONG THE FORWARD
12.7	2207GY2207GY00047674 - SILUTSHANA TO NQUTU FROM SILUTSHANA SUB RANK INTO AND ALONG R68 TO NQUTHU TAXI RAI	NK AND F	RETURN ALONG THE FORWARD ROUTE IN RESERVE
12.8	2207GY2207GY00047675 - HLATHI DAM TO NQUTU FROM HLATHI DAM SUB RANK INTO AND ALONG R68 TO NQUTHU TAXI RAN	IK AND F	ETURN ALONG THE FORWARD ROUTE IN RESERVE.
12.9	2207GY2207GY00047676 - ISANDLWANA TO NQUTHU FROM ISANDLWANA SUB RANK INTO AND ALONG P58,TURN LEFT INTO R68 FORWARD ROUTE IN REVERSE.	AND PR	OCEED TO NQUTHU TAXI RANK AND RETURN ALONG THE
12.10	2207GY2207GY00047678 - NCEPHENI TO NQUTU FROM NCEPHENI SUB TAXI RANK INTO AND ALONG P58,TURN INTO R68 AN ROUTE IN RESERVE.	ID PROC	EED TO NQUTHU TAXI RANK AND RETURN ALONG THE FORWARD
12.11	2207GY2207GY00050375 - MABULULWANE TO NQUTU FROM MABULULWANE SUB TAXI RANK INTO AND ALONG D1297 INTO R68 A	ND PRO	CEED TO NQUTHU TAXI RANK AND RETURN.
12.12	2207GY2207GY00050409 - HLAZAKAZI TO NQUTHO FROM HLAZAKAZI SUB TAXI RANK INTO AND ALONG D1362, INTO R68 AND	PROCEE	D TO NQUTHU TAXI RANK AND RETURN.
12.13	2207GY2207GY00050410 - MBOKODWENI TO NQUTU FROM MBOKODWE TO NQUTHU INTO AND ALONG L1992, INTO R68 PROCEI	ED TO NO	QUTHU TAXI RANK AND RETURN.
12.14	2207GY2207GY00050411 - GRACE SUB TO NQUTU FROM GRACE SUB RANK INTO AND ALONG P53 TO NQUTHU TAXI RANK AN	D RETU	RN.
12.15	2207GY2207GY00050412 - GRACE SUB TO NZIMANDE FROM GRACE SUB RANK, INTO AND ALONG P54, INTO R34, RIGHT INTO P25	51 AND P	ROCEED TO NZIMANDE MINE AND RETURN.
12.16	2207GY2207GY00050413 - GRACE SUB TO NZIMANDE FROM GRACE SUB RANK, INTO AND ALONG P54, INTO R34, RIGHT INTO P25	51 AND P	ROCEED TO NZIMANDE MINE AND RETURN.
12.17	2207GY2207GY00050414 - GRACE SUB TO MONDLO FROM GRACE SUB RANK TO MONDLO ALONG P411 AND RETURN.		
12.18	2207GY2207GY00050415 - GRACE SUB TO DUNDEE FROM GRACE SUB RANK TO DUNDEE, INTO AND ALONG P54, LEFT INTO AN STREET, INTO THE DUNDEE TAXI RANK AND RETURN.	ND ALON	G P34-2, INTO P33 INTO VICTORIA STREET, RIGHT INTO SMITH
12.19	2207GY2207GY900050416 - GRACE SUB TO VRYHEID FROM GRACE SUB RANK TO VRYHEID, INTO AND ALONG P54, RIGHT INTO AND ALONG P34-2, INTO KERK -CHURCH STREET, TO THE VRYHEID TAXI RANK AND RETURN.		
12.20	2207GY2207GY00050417 - GRACE SUB TO KINGSLEY FROM GRACE SUB RANK TO KINGSLEY, INTO AND ALONG P54 TO BLOODR APPROVED TAXI RANK AND RETURN.	IVER, LE	FT INTO P34-2, INTO P33, LEFT INTO KINGSLEY, INTO AN
12.21	2207GY2207GY00050418 - GRACE SUB TO UTRECHT FROM GRACE SUB TAXI RANK, INTO AND ALONG P54, INTO R34 (P41), AND	PROCEE	D TO UTRECHT, LEFT INTO UTRECHT TAXI RANK AND RETURN.
12.22	2207GY2207J51047659 - NQUTU TO NONDWENI FROM NQUTHU TAXI RANK TO NONDWENI TAXI RANK ALONG MAIN ROAD (P36-2 AND RETURN ALONG THE FORWARD ROUTE IN REVERSE.(PICKING UP AND SETTING DOWN PASSENGERS EN ROUTE.		
12.23	2207GY2207J510047669 - NQUTHU TO EMONDLO FROM NQUTHU TO EMONDLO TAXI RANK ALONG P54,TURN OFF AT MASON ROUTE AND RETURN ALONG THE FORWARD ROUTE IN REVERSE.	IDO CRO	SSING WHICH BECOMES R9 PICKING UP AND DROPPING OFF EN



LGKZNG43-2023-JAN

**REGION: ALL** 

12.24

2207J52207J500047660 - NONDWENI TO VRYHEID
FROM NONDWENI INTO ALONG P63-2,LEFT INTO R48(P59-4) AND PROCEED TO MONDLO - VRYHEID ROAD CROSSING WHICH IS R17, TURN LEFT INTO
R34 AND PROCEED INTO AND ALONG EAST STREET,LEFT INTO CHURCH STREET AND TURN LEFT INTO VRYHEID TAXI RANK AND RETURN ALONG
FORWARD ROUTE IN RESERVE.



12.8

### **GAZETTE**

LGKZNG43-2023-JAN

**REGION: ALL** 

	SALAR	Province of KwaZulu-Natal		ALGION. ALL
1)	Application Nur	mber: APP0149329	2)	Gazette Number: LGKZNG43-2023-JAN
3)	Applicant: TR D ID NO. 67022759 Association: UN		4)	Applicant Address: P O BOX 4 UMZIMKHULU 3297
5)	Existing Licence ID NO. NOT APP	e Holder: NOT APPLICABLE PLICABLE	6)	Existing Licence Holder Address: NOT APPLICABLE
7)	Type of applicat	tion: NEW OPERATING LICENCE	8)	Operating Licence Number: NOTAVAILABLE
9)	Vehicle Type: M	MINIBUS	10)	1 X 15 (SEATED) + 0 (STANDING)
11)	Region: HARRY	'GWALA		
12.1	CLYDESDALE P RIGHT TO RIET\ TURN LEFT AT N	ROCEED AND PASS IBISI TOWNSHIP PROCEED AND VLEI TAXI RANK AND HOSPITAL THERE ARE DROP-OF	PASS RIETVLEI FF AND PICK-UP EED AND TURN	MKULU TAXI RANK TURN RIGHT JOIN R56 PROCEED AND PASS SECONDARY SENIOR SECONDARY SCHOOL PROCEED AND TURN S RETURN BACK AND TURN RIGHT JOIN R56 PROCEED ABND RIGHT JOIN MARCHISON STREET AND CROSS MASGRAVE ID RETURN ON THE SAME ROUTE.
12.2	PROCEED AND		QUMARHENI JUG	CEED PASS CLYDSDALE J.S.S. PROCEED AND PASS IBISI/ SHIP CTION PROCEED AND TURN RIGHT JOIN R56, PASS WIMPY D TAXI RANK AND RETURN ON THE SAME ROUTE.
12.3	FROM UMZIMKU TURN RIGHT JO		PROCEED AND T	AND PASS IBISI TOWNSHIP,RIETVLEI LOCATION PROCEED AND TURN LEFT JOIN R56 PASS CEDAVILLE PROCEED AND TURN RIGHT TE.
12.4	3100LL22068T10047952 - UMZIMKULU - PIETERMARITZBURG FROM UMZIMKHULU TAXI RANK TURN LEFT JOIN R56 PASS IXOPO PROCEED AND PASS RICHMOND PROCEED AND PASS THORNVILLE PROCEED AND JOIN ALEXANDER PROCEED TURN LEFT JOIN CHIEF ALBERT STREET PROCEED TURN RIGHT JOIN LANGALIBALELE STREET PROCEED TURN LEFT JOIN BOSCHOF TURN LEFT TO SHOPRITE PIETERMARITZBURG TAXI RANK AND RETURN ON THE SAME ROUTE.			
12.5	UMZIMKHULU T. N3 PASS CAMPE ROAD PROCEEL	ERDOWN PASS MARIAN HILL TOLL PLAZA PROCEED . D JOIN M31 OLD MAIN ROAD (DROP OFF) AND PROCE	AND TURN LEFT ED AND TURN F	OND PROCEED AND TURN RIGHT JOIN UMLAAS ROAD AND JOIN T TO M1 RICHMOND ROAD OFF RAMP TURN LEFT TO RICHMOND RIGHT TO CROMPTON ROAD TURN LEFT TO M13 PROCEED AND D AND TURN TO DURBAN THEATRE LANE TAXI RANK.
	JOIN N3 TAKE N	113 OFF RAMP PROCEED ON M13 TURN LEFT TO M31 DIN N3 PROCEED TURN RIGHT TO BEREA ROAD JOIN	OLD MAIN ROA	R56 PASS IXOPO,PASS RICHMOND TURN RIGHT TO UMLAAS ROAD D (DROP OFF PROCEED AND TURN RIGHT TO CROMPTON TURN AND TURN LEFT TO BROOK ROAD AND TURN RIGHT TO DURBAN
		ASS CAMPER DOWN TURN LEFT TO UMLAAS ROAD T		TO RUSSELL STREET TURN LEFT TO PINE STREET JOIN N3 PASS 56 PASS RICHMOND PASS IXOPO PROCEED TURN RIGHT TO
12.6	3100LL3100Ll10	047063 - UMZIMKULU - UMTATA		
	RIETVLEI LOCAT	TION AND HOSPITAL PROCEED AND TURN LEFT JOIN	I N2 PASS MT. A CEED PASS NOF	I PROCEED AND PASS IBISI LOCATION PROCEED AND PASS YLIFF PASS MT. FRERE. THERE ARE DROP OFFS, PASS QUMBU. RTH CREST CROSS UMTATA BRIDGE PROCEED AND TURN RIGHT. ITE.
12.7	3100LL3100LL00	0047956 - UMZIMKULU - RIETVLEI		
	PICK-UPS PASS KWAZULU AND MATUGULU BRI & PICK-UPS) PF PICKUPS) PROO & PICK-UPS) PR	STRAL HOEK BRANCH (DROP-OFF & PICK-UPS) PRO SLOVAS (DROP-OFFS & PICK-UPS) PROCESS TO DUZ DGE,TO MLOZANA (DROP-OFFS & PICK-UPS) PROCEE ROCEED & CROSS ELUCINGWENI BRIDGE TO KOKSH SEED TO KWANKOSI STOP (DROP-OFFS & PICK-UPS)	CEED TO ELUTI ZE & S.DAMOYI T ED AND CROSS ILL STOP (DROF PROCESS & PA J.S.S. PROCEED	SDALE PASS MABHOLIDI BRANCH AND THERE ARE DROP-OFFS & HUMENI THERE ARE (DROP-OFFS & PICK UPS) PROCESS TO ITHERE ARE (DROP-OFFS & PICK-UPS) PROCEED AND CROSS BISI LOCATION TO ESIMPINTSHWEN! & ESIHLAHLENI (DROP-OFFS POFF & PICKUPS) PROCEED TO KWANKOSI STOP (DROP-OFF & S GRAVE YARD TO PHOLAPAK! & MAHOBE BRANCH (DROP-OFFS ) AND CROSS DONKERHOEK BRIDGE & PASS BRIDGE PASS
120	2100112100050	00470E4 EDOM HMZIMKUH ILI TAVI DANK TUDN LEET	IOIN DEC DOO	CEED AND DAKE CADIERDOOK STATION DROCEED AND DAKE AND

3100Ll3100O500047954 - FROM UMZIMKHULU TAXI RANK TURN LEFT JOIN R56 PROCEED AND PASS CARISBROOK STATION PROCEED AND PASS AND HOPEWELL BRANCH AND TURN LEFT JOIN MARGARET STREET PASS IXOPO HIGH SCHOOL PROCEED AND PASS KFC AND TURN RIGHT TO IXOPO TAXI RANK AND RETURN ONTHE ROUTE.

N.B:THERE ARE PICK-UPS AND DROP-OFFS ALONG THE WAY.



LGKZNG43-2023-JAN

1)	Application Number: APP0149330		Gazette Number: LGKZNG43-2023-JAN	
3)	Applicant: PE MASEKO ID NO. 7703205408083 Association: NQUTHU DISTRICT PIONEERS TAXI ASSOC.	4)	Applicant Address: PO BOX 436 NQUTHU	
5)	Existing Licence Holder: NOT APPLICABLE ID NO. NOT APPLICABLE	6)	3135 Existing Licence Holder Address: NOT APPLICABLE	
7)	Type of application: NEW OPERATING LICENCE	8)	Operating Licence Number: NOTAVAILABLE	
9)	Vehicle Type: MINIBUS	10)	1 X 15 (SEATED) + 0 (STANDING)	
11)	Region: UMZINYATHI			
12.1	2207GY2207BP10047658 - NQUTHU TO DUNDEE FROM NQUTHU TAXI RANK, INTO P36/2 INTO R68, LEFT INTO R33 INTO VICT RETURN TO NQUTHU ALONG THE FORWARD ROUTE IN REVERSE.	ORIA ST	REET, RIGHT INTO SMITH STREET INTO DUNDEE TAXI RANK AND	
12.2	2207GY2207GY00047664 - NQUTU TO QHUDENI FROM NQUTHU TAXI RANK INTO AND ALONG R68 AND AND TURN RIGHT IN ALONG THE FOWARD ROUTE IN REVERSE.	ITO P16/	3 TO P32 KWABALOYI QHUDENI AND RETURN TO NQUTHU WITH	
12.3	2207GY2207GY00047665 - SIBONGILE TO NQUTU FROM SIBONGILE ALONG L1993 INTO R68 AND PROCEED INTO NQUTHU TA	XI RANK	AND RETURN.	
12.4	2207GY2207GY00047666 - MABULULWANE TO NQUTU FROM MABULULWANE SUB TAXI RANK INTO AND ALONG D1297 INTO R68 A	ND PRO	CEED TO NQUTHU TAXI RANK AND RETURN.	
12.5	2207GY2207GY00047672 - ZICOLE TO NQUTU FROM KWAMBATHA TRADING STORE INTO AND ALONG D1347,RIGHT INTO FORWARD ROUTE IN REVERSE.	P54 AND	PROCEED TO NQUTHU TAXI RANK AND RETURN ALONG THE	
12.6	2207GY2207GY00047673 - ST. AUGUSTINE TO NQUTU FROM AUGUSTINE'S SCHOOL INTO AND ALONG D1361,RIGHT INTO R68 AND ROUTE IN RESERVE.	D PROCE	EED TO NQUTHU TAXI RANK AND RETURN ALONG THE FORWARD	
12.7	2207GY2207GY00047674 - SILUTSHANA TO NQUTU FROM SILUTSHANA SUB RANK INTO AND ALONG R68 TO NQUTHU TAXI RAN	NK AND F	RETURN ALONG THE FORWARD ROUTE IN RESERVE	
12.8	2207GY2207GY00047675 - HLATHI DAM TO NQUTU FROM HLATHI DAM SUB RANK INTO AND ALONG R68 TO NQUTHU TAXI RAN	IK AND F	EETURN ALONG THE FORWARD ROUTE IN RESERVE.	
12.9	2207GY2207GY00047676 - ISANDLWANA TO NQUTHU FROM ISANDLWANA SUB RANK INTO AND ALONG P58,TURN LEFT INTO R68 FORWARD ROUTE IN REVERSE.	AND PR	OCEED TO NQUTHU TAXI RANK AND RETURN ALONG THE	
12.10	2207GY2207GY00047678 - NCEPHENI TO NQUTU FROM NCEPHENI SUB TAXI RANK INTO AND ALONG P58,TURN INTO R68 AN ROUTE IN RESERVE.	ID PROC	EED TO NQUTHU TAXI RANK AND RETURN ALONG THE FORWARD	
12.11	2207GY2207GY00050375 - MABULULWANE TO NQUTU FROM MABULULWANE SUB TAXI RANK INTO AND ALONG D1297 INTO R68 A	ND PRO	CEED TO NQUTHU TAXI RANK AND RETURN.	
12.12	2207GY2207GY00050409 - HLAZAKAZI TO NQUTHO FROM HLAZAKAZI SUB TAXI RANK INTO AND ALONG D1362, INTO R68 AND F	PROCEE	D TO NQUTHU TAXI RANK AND RETURN.	
12.13	2207GY2207GY00050410 - MBOKODWENI TO NQUTU FROM MBOKODWE TO NQUTHU INTO AND ALONG L1992, INTO R68 PROCES	ED TO NO	QUTHU TAXI RANK AND RETURN.	
12.14	2207GY2207GY00050411 - GRACE SUB TO NQUTU FROM GRACE SUB RANK INTO AND ALONG P53 TO NQUTHU TAXI RANK AN	D RETU	RN.	
12.15	2207GY2207GY00050412 - GRACE SUB TO NZIMANDE FROM GRACE SUB RANK, INTO AND ALONG P54, INTO R34, RIGHT INTO P25	1 AND P	ROCEED TO NZIMANDE MINE AND RETURN.	
12.16	2207GY2207GY00050413 - GRACE SUB TO NZIMANDE FROM GRACE SUB RANK, INTO AND ALONG P54, INTO R34, RIGHT INTO P25	1 AND P	ROCEED TO NZIMANDE MINE AND RETURN.	
12.17	2207GY2207GY00050414 - GRACE SUB TO MONDLO FROM GRACE SUB RANK TO MONDLO ALONG P411 AND RETURN.			
12.18	2207GY2207GY00050415 - GRACE SUB TO DUNDEE FROM GRACE SUB RANK TO DUNDEE, INTO AND ALONG P54, LEFT INTO AN STREET, INTO THE DUNDEE TAXI RANK AND RETURN.	ID ALON	G P34-2, INTO P33 INTO VICTORIA STREET, RIGHT INTO SMITH	
12.19	2207GY2207GY00050416 - GRACE SUB TO VRYHEID FROM GRACE SUB RANK TO VRYHEID, INTO AND ALONG P54, RIGHT INTO ARANK AND RETURN,	AND ALO	NG P34-2, INTO KERK –CHURCH STREET, TO THE VRYHEID TAXI	
12.20	2207GY2207GY00050417 - GRACE SUB TO KINGSLEY FROM GRACE SUB RANK TO KINGSLEY, INTO AND ALONG P54 TO BLOODRI APPROVED TAXI RANK AND RETURN.	IVER, LE	FT INTO P34-2, INTO P33, LEFT INTO KINGSLEY, INTO AN	
12.21	2207GY2207GY00050418 - GRACE SUB TO UTRECHT FROM GRACE SUB TAXI RANK, INTO AND ALONG P54, INTO R34 (P41), AND	PROCEE	D TO UTRECHT, LEFT INTO UTRECHT TAXI RANK AND RETURN.	
12.22	2207GY2207J510047659 - NQUTU TO NONDWENI FROM NQUTHU TAXI RANK TO NONDWENI TAXI RANK ALONG MAIN ROAD (I UP AND SETTING DOWN PASSENGERS EN ROUTE.	P36-2 AN	ID RETURN ALONG THE FORWARD ROUTE IN REVERSE.(PICKING	
12.23	2207GY2207J510047669 - NQUTHU TO EMONDLO FROM NQUTHU TO EMONDLO TAXI RANK ALONG P54,TURN OFF AT MASONDO CROSSING WHICH BECOMES R9 PICKING UP AND DROPPING OFF EN ROUTE AND RETURN ALONG THE FORWARD ROUTE IN REVERSE.			
12.24	2207J52207J500047660 - NONDWENI TO VRYHEID FROM NONDWENI INTO ALONG P63-2,LEFT INTO R48(P59-4) AND PROCEED R34 AND PROCEED INTO AND ALONG EAST STREET,LEFT INTO CHURCH STORWARD ROUTE IN RESERVE.			



LGKZNG43-2023-JAN

1)	Application Number: APP0149331	2)	Gazette Number: LGKZNG43-2023-JAN
3)	Applicant: BA MNCUBE ID NO. 4611110684081 Association: NQUTHU DISTRICT PIONEERS TAXI ASSOC.	4)	Applicant Address: P.O BOX 436 NQUTHU 3135
5)	Existing Licence Holder: NOT APPLICABLE ID NO. NOT APPLICABLE	6)	Existing Licence Holder Address: NOT APPLICABLE
7)	Type of application: NEW OPERATING LICENCE	8)	Operating Licence Number: NOTAVAILABLE
9)	Vehicle Type: MINIBUS	10)	1 X 15 (SEATED) + 0 (STANDING)
11)	Region: UMZINYATHI		
12.1	2207GY2207BP10047658 - NQUTHU TO DUNDEE	,	
	FROM NQUTHU TAXI RANK, INTO P36/2 INTO R68, LEFT INTO R33 INTO V RETURN TO NQUTHU ALONG THE FORWARD ROUTE IN REVERSE.	ICTORIA ST	REET, RIGHT INTO SMITH STREET INTO DUNDEE TAXI RANK AND
12.2	2207GY2207GY00047664 - NQUTU TO QHUDENI FROM NQUTHU TAXI RANK INTO AND ALONG R68 AND AND TURN RIGH ALONG THE FOWARD ROUTE IN REVERSE.	T INTO P16/	3 TO P32 KWABALOYI QHUDENI AND RETURN TO NQUTHU WITH
12.3	2207GY2207GY00047665 - SIBONGILE TO NQUTU FROM SIBONGILE ALONG L1993 INTO R68 AND PROCEED INTO NQUTHU	J TAXI RANK	AND RETURN.
12.4	2207GY2207GY00047666 - MABULULWANE TO NQUTU FROM MABULULWANE SUB TAXI RANK INTO AND ALONG D1297 INTO R6	88 AND PRO	CEED TO NQUTHU TAXI RANK AND RETURN.
12.5	2207GY2207GY00047672 - ZICOLE TO NQUTU FROM KWAMBATHA TRADING STORE INTO AND ALONG D1347,RIGHT IN FORWARD ROUTE IN REVERSE.	TO P54 AND	PROCEED TO NQUTHU TAXI RANK AND RETURN ALONG THE
12.6	2207GY2207GY00047673 - ST. AUGUSTINE TO NQUTU FROM AUGUSTINE'S SCHOOL INTO AND ALONG D1361,RIGHT INTO R68 ROUTE IN RESERVE.	AND PROCE	EED TO NQUTHU TAXI RANK AND RETURN ALONG THE FORWARD
12.7	2207GY2207GY00047674 - SILUTSHANA TO NQUTU FROM SILUTSHANA SUB RANK INTO AND ALONG R68 TO NQUTHU TAXI	RANK AND I	RETURN ALONG THE FORWARD ROUTE IN RESERVE
12.8	2207GY2207GY00047675 - HLATHI DAM TO NQUTU FROM HLATHI DAM SUB RANK INTO AND ALONG R68 TO NQUTHU TAXI F	RANK AND F	RETURN ALONG THE FORWARD ROUTE IN RESERVE.
12.9	2207GY2207GY00047676 - ISANDLWANA TO NQUTHU FROM ISANDLWANA SUB RANK INTO AND ALONG P58,TURN LEFT INTO FORWARD ROUTE IN REVERSE.	R68 AND PF	ROCEED TO NQUTHU TAXI RANK AND RETURN ALONG THE
12.10	2207GY2207GY00047678 - NCEPHENI TO NQUTU FROM NCEPHENI SUB TAXI RANK INTO AND ALONG P58,TURN INTO R68 ROUTE IN RESERVE.	AND PROC	EED TO NQUTHU TAXI RANK AND RETURN ALONG THE FORWAR
12.11	2207GY2207GY00050375 - MABULULWANE TO NQUTU FROM MABULULWANE SUB TAXI RANK INTO AND ALONG D1297 INTO RE	88 AND PRO	CEED TO NQUTHU TAXI RANK AND RETURN.
12.12	2207GY2207GY00050409 - HLAZAKAZI TO NQUTHO FROM HLAZAKAZI SUB TAXI RANK INTO AND ALONG D1362, INTO R68 AN	ND PROCEE	D TO NQUTHU TAXI RANK AND RETURN.
12.13	2207GY2207GY00050410 - MBOKODWENI TO NQUTU FROM MBOKODWE TO NQUTHU INTO AND ALONG L1992, INTO R68 PRO	CEED TO N	QUTHU TAXI RANK AND RETURN.
12.14	2207GY2207GY00050411 - GRACE SUB TO NQUTU FROM GRACE SUB RANK INTO AND ALONG P53 TO NQUTHU TAXI RANK	AND RETU	RN.
12.15	2207GY2207GY00050412 - GRACE SUB TO NZIMANDE FROM GRACE SUB RANK, INTO AND ALONG P54, INTO R34, RIGHT INTO	P251 AND F	PROCEED TO NZIMANDE MINE AND RETURN.
12.16	2207GY2207GY00050413 - GRACE SUB TO NZIMANDE FROM GRACE SUB RANK, INTO AND ALONG P54, INTO R34, RIGHT INTO	P251 AND F	PROCEED TO NZIMANDE MINE AND RETURN.
12.17	2207GY2207GY00050414 - GRACE SUB TO MONDLO FROM GRACE SUB RANK TO MONDLO ALONG P411 AND RETURN.		
12.18	2207GY2207GY00050415 - GRACE SUB TO DUNDEE FROM GRACE SUB RANK TO DUNDEE, INTO AND ALONG P54, LEFT INTO STREET, INTO THE DUNDEE TAXI RANK AND RETURN.	AND ALON	G P34-2, INTO P33 INTO VICTORIA STREET, RIGHT INTO SMITH
12.19	2207GY2207GY00050416 - GRACE SUB TO VRYHEID FROM GRACE SUB RANK TO VRYHEID, INTO AND ALONG P54, RIGHT INT RANK AND RETURN,	TO AND ALC	ONG P34-2, INTO KERK -CHURCH STREET, TO THE VRYHEID TAX
12.20	2207GY2207GY00050417 - GRACE SUB TO KINGSLEY FROM GRACE SUB RANK TO KINGSLEY, INTO AND ALONG P54 TO BLOO APPROVED TAXI RANK AND RETURN.	DRIVER, LE	FT INTO P34-2, INTO P33, LEFT INTO KINGSLEY, INTO AN
12.21	2207GY2207GY00050418 - GRACE SUB TO UTRECHT FROM GRACE SUB TAXI RANK, INTO AND ALONG P54, INTO R34 (P41), AI	ND PROCEE	ED TO UTRECHT, LEFT INTO UTRECHT TAXI RANK AND RETURN.
12.22	2207GY2207J510047659 - NQUTU TO NONDWENI FROM NQUTHU TAXI RANK TO NONDWENI TAXI RANK ALONG MAIN ROA UP AND SETTING DOWN PASSENGERS EN ROUTE.	AD (P36-2 AN	ID RETURN ALONG THE FORWARD ROUTE IN REVERSE.(PICKING
12.23	2207GY2207J510047669 - NQUTHU TO EMONDLO FROM NQUTHU TO EMONDLO TAXI RANK ALONG P54,TURN OFF AT MAS ROUTE AND RETURN ALONG THE FORWARD ROUTE IN REVERSE.	SONDO CRO	OSSING WHICH BECOMES R9 PICKING UP AND DROPPING OFF E
12.24	2207J52207J500047660 - NONDWENI TO VRYHEID FROM NONDWENI INTO ALONG P63-2,LEFT INTO R48(P59-4) AND PROCE R34 AND PROCEED INTO AND ALONG EAST STREET,LEFT INTO CHURCH FORWARD ROUTE IN RESERVE.		



LGKZNG43-2023-JAN

4)	Application Number: APP0140222	~	Gazatta Number: LGKZNG42 2022 IANI
<i>'</i>	Application Number: APP0149332	2)	Gazette Number: LGKZNG43-2023-JAN
,	Applicant: SIKHAKHENE PV ID NO. 5601290736081 Association: NQUTHU DISTRICT PIONEERS TAXI ASSOC.	4)	Applicant Address: PO BOX 436 NQUTHU
	Existing Licence Holder: NOT APPLICABLE ID NO. NOT APPLICABLE	6)	3135 Existing Licence Holder Address: NOT APPLICABLE
7)	Type of application: NEW OPERATING LICENCE	8)	Operating Licence Number: NOTAVAILABLE
9)	Vehicle Type: MINIBUS	10)	1 X 15 (SEATED) + 0 (STANDING)
11)	Region: UMZINYATHI		
12.1	2207GY2207BP10047658 - NQUTHU TO DUNDEE		
	FROM NQUTHU TAXI RANK, INTO P36/2 INTO R68, LEFT INTO R33 INTO RETURN TO NQUTHU ALONG THE FORWARD ROUTE IN REVERSE.	VICTORIA ST	REET, RIGHT INTO SMITH STREET INTO DUNDEE TAXI RANK AND
12.2	2207GY2207GY00047664 - NQUTU TO QHUDENI FROM NQUTHU TAXI RANK INTO AND ALONG R68 AND AND TURN RIGH ALONG THE FOWARD ROUTE IN REVERSE.	HT INTO P16/	3 TO P32 KWABALOYI QHUDENI AND RETURN TO NQUTHU WITH
12.3	2207GY2207GY00047665 - SIBONGILE TO NQUTU FROM SIBONGILE ALONG L1993 INTO R68 AND PROCEED INTO NQUTHI	U TAXI RANK	AND RETURN.
12.4	2207GY2207GY00047666 - MABULULWANE TO NQUTU FROM MABULULWANE SUB TAXI RANK INTO AND ALONG D1297 INTO R	68 AND PRO	CEED TO NQUTHU TAXI RANK AND RETURN.
12.5	2207GY2207GY00047672 - ZICOLE TO NQUTU FROM KWAMBATHA TRADING STORE INTO AND ALONG D1347,RIGHT IN FORWARD ROUTE IN REVERSE.	NTO P54 AND	PROCEED TO NQUTHU TAXI RANK AND RETURN ALONG THE
12.6	2207GY2207GY00047673 - ST. AUGUSTINE TO NOUTU FROM AUGUSTINE'S SCHOOL INTO AND ALONG D1361,RIGHT INTO R68 ROUTE IN RESERVE.	3 AND PROCE	EED TO NQUTHU TAXI RANK AND RETURN ALONG THE FORWARD
12.7	2207GY2207GY00047674 - SILUTSHANA TO NQUTU FROM SILUTSHANA SUB RANK INTO AND ALONG R68 TO NQUTHU TAXI	I RANK AND F	RETURN ALONG THE FORWARD ROUTE IN RESERVE
12.8	2207GY2207GY00047675 - HLATHI DAM TO NQUTU FROM HLATHI DAM SUB RANK INTO AND ALONG R68 TO NQUTHU TAXI		
12.9	2207GY2207GY00047676 - ISANDLWANA TO NQUTHU FROM ISANDLWANA SUB RANK INTO AND ALONG P58,TURN LEFT INTO FORWARD ROUTE IN REVERSE.	R68 AND PR	OCEED TO NQUTHU TAXI RANK AND RETURN ALONG THE
12.10	2207GY2207GY00047678 - NCEPHENI TO NQUTU FROM NCEPHENI SUB TAXI RANK INTO AND ALONG P58,TURN INTO R6 ROUTE IN RESERVE.	8 AND PROC	EED TO NQUTHU TAXI RANK AND RETURN ALONG THE FORWARD
12.11	2207GY2207GY00050375 - MABULULWANE TO NQUTU FROM MABULULWANE SUB TAXI RANK INTO AND ALONG D1297 INTO R	68 AND PRO	CEED TO NQUTHU TAXI RANK AND RETURN.
12.12	2207GY2207GY00050409 - HLAZAKAZI TO NQUTHO FROM HLAZAKAZI SUB TAXI RANK INTO AND ALONG D1362, INTO R68 A	ND PROCEE	D TO NQUTHU TAXI RANK AND RETURN.
12.13	2207GY2207GY00050410 - MBOKODWENI TO NQUTU FROM MBOKODWE TO NQUTHU INTO AND ALONG L1992, INTO R68 PRO	DCEED TO NO	QUTHU TAXI RANK AND RETURN.
12.14	2207GY2207GY00050411 - GRACE SUB TO NQUTU FROM GRACE SUB RANK INTO AND ALONG P53 TO NQUTHU TAXI RANK	CAND RETU	RN.
12.15	2207GY2207GY00050412 - GRACE SUB TO NZIMANDE FROM GRACE SUB RANK, INTO AND ALONG P54, INTO R34, RIGHT INTO	) P251 AND P	PROCEED TO NZIMANDE MINE AND RETURN.
12.16	2207GY2207GY00050413 - GRACE SUB TO NZIMANDE FROM GRACE SUB RANK, INTO AND ALONG P54, INTO R34, RIGHT INTO	) P251 AND P	PROCEED TO NZIMANDE MINE AND RETURN.
12.17	2207GY2207GY00050414 - GRACE SUB TO MONDLO FROM GRACE SUB RANK TO MONDLO ALONG P411 AND RETURN.		
12.18	2207GY2207GY00050415 - GRACE SUB TO DUNDEE FROM GRACE SUB RANK TO DUNDEE, INTO AND ALONG P54, LEFT INTO STREET, INTO THE DUNDEE TAXI RANK AND RETURN.	O AND ALON	G P34-2, INTO P33 INTO VICTORIA STREET, RIGHT INTO SMITH
12.19	2207GY2207GY00050416 - GRACE SUB TO VRYHEID FROM GRACE SUB RANK TO VRYHEID, INTO AND ALONG P54, RIGHT IN RANK AND RETURN,	ITO AND ALC	ONG P34-2, INTO KERK -CHURCH STREET, TO THE VRYHEID TAXI
12.20	2207GY2207GY00050417 - GRACE SUB TO KINGSLEY FROM GRACE SUB RANK TO KINGSLEY, INTO AND ALONG P54 TO BLOODRIVER, LEFT INTO P34-2, INTO P33, LEFT INTO KINGSLEY, INTO AN APPROVED TAXI RANK AND RETURN.		
12.21	2207GY2207GY00050418 - GRACE SUB TO UTRECHT FROM GRACE SUB TAXI RANK, INTO AND ALONG P54, INTO R34 (P41), A	AND PROCEE	ED TO UTRECHT, LEFT INTO UTRECHT TAXI RANK AND RETURN.
12.22	2207GY2207J510047659 - NQUTU TO NONDWENI FROM NQUTHU TAXI RANK TO NONDWENI TAXI RANK ALONG MAIN RO. UP AND SETTING DOWN PASSENGERS EN ROUTE.	AD (P36-2 AN	ID RETURN ALONG THE FORWARD ROUTE IN REVERSE.(PICKING
12.23	2207GY2207J510047669 - NQUTHU TO EMONDLO FROM NQUTHU TO EMONDLO TAXI RANK ALONG P54,TURN OFF AT MA ROUTE AND RETURN ALONG THE FORWARD ROUTE IN REVERSE.	SONDO CRC	OSSING WHICH BECOMES R9 PICKING UP AND DROPPING OFF EN
12.24	2207J52207J500047660 - NONDWENI TO VRYHEID FROM NONDWENI INTO ALONG P63-2, LEFT INTO R48(P59-4) AND PROC R34 AND PROCEED INTO AND ALONG EAST STREET, LEFT INTO CHURC FORWARD ROUTE IN RESERVE.		



LGKZNG43-2023-JAN

1)	Application Number: APP0149333	2)	Gazette Number: LGKZNG43-2023-JAN
3)	Applicant: JN DUMA ID NO. 6412030602081 Association: IXOPO & DISTRICT TAXI ASSOCIATION	4)	Applicant Address: P O BOX 773 IXOPO
	ASSOCIATION A DISTRICT TAXI ASSOCIATION		
5)	Existing Licence Holder: NOT APPLICABLE ID NO. NOT APPLICABLE	6)	3276 Existing Licence Holder Address: NOT APPLICABLE
7)	Type of application: NEW OPERATING LICENCE	8)	Operating Licence Number: NOTAVAILABLE
9)	Vehicle Type: MINIBUS	10)	1 X 15 (SEATED) + 0 (STANDING)
11)	Region: HARRY GWALA		
12.1	22069U22068T10051090 - IXOPO TO PIETERMARITZBURG		
	FROM IXOPO RANK, TURN RIGHT INTO P312 ROAD, TURN TO LEFT P5-2 ROARICHMOND, THORNVILLE INTO ALEXANDER ROAD, PIETERMARITZBURG TUTURN RIGHT INTO LANGALIBALELE (LONGMARKET) STREET, TURN LEFT INTAXI RANK AND RETURN TO IXOPO USING THE SAME ROUTE.	JRN LEFT	DURBAN ROAD - CHIEF ALBERT LUTHULI (COMMERCIAL) STREET,
12.2	22069U22069U00051091 - IXOPO TO BLAZIUS STORE		
	FROM IXOPO TAXI RANK, TURN RIGHT INTO P 312, TURN LEFT TO P23–1 PA DROPPING OF PASSENGERS AND RETURN TO IXOPO TAXI RANK USING TH		
12.3	22069U22069U00051092 - IXOPO TO HIGHFLATS		
	FROM IXOPO TAXI RANK TURN RIGHT INTO P312 ROAD, AFTER 2KM TURN F TURN LEFT INTO THE HIGHFLATS TAXI RANK. PICKING-UP AND DROPPING SAME ROUTE AS THE FORWARD ROUTE.	RIGHT IN OFF OF I	TO P 22-2 ROAD TO HIGHFLATS AND ABOUT 25KM FROM IXOPO PASSENGERS ALONG THE ROUTE. RETURN TO IXOPO USING THE
12.4	22069U22069U00051094 - IXOPO TO EMASAMINI		
	FROM IXOPO TAXI RANK RIGHT INTO P312 ROAD 1KM TURN LEFT INTO P23 ROAD P507 INTO P531 TO HELLA ROAD OR D166 SODO STORE OR D232 GO ALONG THE ROUTE. RETURN TO IXOPO USING THE SAME ROUTE	–1 ROAD YINTAB <i>A</i>	ABOUT 25KM TURN RIGHT INTO P114 ROAD OR ALTERNATIVE KRALL EMASAMINI. PICKING AND DROPPING PASSENGERS
12.5	22069U22069U00051095 - IXOPO TO HLANGANANI		
	FROM IXOPO TAXI RANK TURN RIGHT INTO P312 ROAD AFTER 1 KM TURN L HLANGANANI,P507,P114,D295. PICKING AND DROPPING OF PASSENGERS A	EFT INT	O P23–1 ROAD AND ALTERNATIVE ROAD TO HE ROUTE. RETURN ROUTE TO IXOPO USING THE SAME ROUTE.
12.6	22069U22069U00051096 - IXOPO TO LUFAFA		
	FROM IXOPO TAXI RANK TURN RIGHT INTO P23-1 ROAD AFTER 15KM TURN A3391 AND A3390 INTO LUFAFA. PICKING AND DROPPING PASSENGERS ALG		
12.7	22069U22069U00051097 - IXOPO TO MADZIKANE		
	FROM IXOPO TAXI RANK TURN RIGHT INTO P312 ROAD AFTER 1KM TURN L P122 ROAD AND 6KM INTO P46 ROAD TO P8-3 ROAD TURN LEFT FROM P89 PASSENGERS), PROCEEDING INTO D141 ROAD TO MADZIKANE LOCATION. IXOPO USING THE SAME ROUTE AS FORWARD ROUTE.	ROAD IN	TO CREIGHTON VILLAGE (PICKING AND DROPPING OF
12.8	22069U22069U00051098 - IXOPO TO MAHEHLE		
	FROM IXOPO TAXI RANK, TURN RIGHT INTO P312 ROAD AFTER 1KM TURN L ROAD AFTER ABOUT 8KM ON P122 TURN LEFT INTO D380 ROAD 3KM TURN PASSENGERS ALONG THE ROUTE. RETURN TO IXOPO USING THE SAME RO	RIGHT II	
12.9	22069U22069U00051099 - IXOPO TO EMAZABEKWENI		
	IXOPO TO EMAZABEKWENI TURN RIGHT INTO P312 ROAD FROM P 312 ROA ROAD ABOUT 8KM TURN RIGHT INTO A2350 ROAD OR LEFT INTO D960 ROA IXOPO USING THE SAME ROUTE.		
12.10	22069U22069U00051100 - IXOPO TO NOKWEJA		
	FROM IXOPO TAXI RANK TURN LEFT INTO P312 ROAD TURN INTO P408 RO. 10KM AND TURN LEFT INTO P112 ROAD, PROCEED ABOUT 10KM AND TURN PASSENGERS ALONG THE ROUTE. RETURN TO IXOPO USING THE SAME RO	N LEFT IN	
12.11	22069U22069U00051102 - IXOPO TO SANDANEZWE FARM		
	FROM IXOPO TAXI RANK, TURN RIGHT INTO P312 ROAD AND TURN LEFT IN INTO D818 TO SANDANEZWE FARM. NO PICKING AND DROPPING PASSENG		
12.12	22069U2206A010051101 - IXOPO TO RICHMOND FROM IXOPO TAXI RANK TURN RIGHT INTO P312 AFTER 1KM TURN LEFT IN PROCEED TO SHEPTONE STREET AND NELSON STREET TAXI RANKS. NO PIXOPO USING THE SAME ROUTE.		
12.13	22069U2206LS10051133 - IXOPO TAXI RANK TO DURBAN.		
	FROM IXOPO RANK, TURN RIGHT INTO P312 ROAD, TURN TO LEFT P5-2 RO, THORNVILLE INTO DURBAN ROAD, INTO N3, PASS TOLLGATE, INTO OLD DULEFT INTO WEST STREET, LEFT INTO BROOK STREET RANK 68B. OFFLOAD	ITCH RO	AD, LEFT INTO MARKET STREET, PASS BEREA RAILWAY STATION,

12.8



### **GAZETTE**

LGKZNG43-2023-JAN

**REGION: ALL** 

	Province of KwaZuiu-Natai		1123/3/11/122		
1)	Application Number: APP0149334	2)	Gazette Number: LGKZNG43-2023-JAN		
3)	Applicant: TR DLAMINI ID NO. 6702275587082 Association: UMZIMKHULU TAXI OWNERS ASSOCIATI	<b>4)</b> ON	Applicant Address: P O BOX 4 UMZIMKHULU 3297		
5)	Existing Licence Holder: NOT APPLICABLE ID NO. NOT APPLICABLE	6)	Existing Licence Holder Address: NOT APPLICABLE		
7)	Type of application: NEW OPERATING LICENCE	8)	Operating Licence Number: NOTAVAILABLE		
9)	Vehicle Type: MINIBUS	10)	1 X 15 (SEATED) + 0 (STANDING)		
11)	Region: HARRY GWALA				
12.1	CLYDESDALE PROCEED AND PASS IBISI TOWNSHIP PROC RIGHT TO RIETVLEI TAXI RANK AND HOSPITAL THERE ARE TURN LEFT AT MAGALELA JOIN N2 DROP -OFF AND PICK-U STREET PROCEED AND TURN LEFT JOIN FIELD STREET TO	EED AND PASS RIETVLE DROP-OFF AND PICK-U PS PROCEED AND TURN ) HARDING TAXI RANK A			
12.2		PASS NGQUMARHENI JU	OCEED PASS CLYDSDALE J.S.S. PROCEED AND PASS IBISI/ SHIP JCTION PROCEED AND TURN RIGHT JOIN R56, PASS WIMPY ND TAXI RANK AND RETURN ON THE SAME ROUTE.		
12.3		STREET PROCEED AND	D AND PASS IBISI TOWNSHIP, RIETVLEI LOCATION PROCEED AND TURN LEFT JOIN R56 PASS CEDAVILLE PROCEED AND TURN RIGHT ITE.		
12.4	3100LL22068T10047952 - UMZIMKULU - PIETERMARITZBURG  FROM UMZIMKHULU TAXI RANK TURN LEFT JOIN R56 PASS IXOPO PROCEED AND PASS RICHMOND PROCEED AND PASS THORNVILLE PROCEED AND JOIN ALEXANDER PROCEED TURN LEFT JOIN CHIEF ALBERT STREET PROCEED TURN RIGHT JOIN LANGALIBALELE STREET PROCEED TURN LEFT JOIN LOSCHOF TURN LEFT TO SHOPRITE PIETERMARITZBURG TAXI RANK AND RETURN ON THE SAME ROUTE.				
12.5	N3 PASS CAMPERDOWN PASS MARIAN HILL TOLL PLAZA P	ROCEED AND TURN LEF ND PROCEED AND TURN	MOND PROCEED AND TURN RIGHT JOIN UMLAAS ROAD AND JOIN IT TO M1 RICHMOND ROAD OFF RAMP TURN LEFT TO RICHMOND RIGHT TO CROMPTON ROAD TURN LEFT TO M13 PROCEED AND AD AND TURN TO DURBAN THEATRE LANE TAXI RANK.		
	JOIN N3 TAKE M13 OFF RAMP PROCEED ON M13 TURN LEF	T TO M31 OLD MAIN RO	R56 PASS IXOPO,PASS RICHMOND TURN RIGHT TO UMLAAS ROAD AD (DROP OFF PROCEED AND TURN RIGHT TO CROMPTON TURN TAND TURN LEFT TO BROOK ROAD AND TURN RIGHT TO DURBAN		
			TO RUSSELL STREET TURN LEFT TO PINE STREET JOIN N3 PASS R56 PASS RICHMOND PASS IXOPO PROCEED TURN RIGHT TO		
12.6	3100LL3100Ll10047063 - UMZIMKULU - UMTATA				
	RIETVLEI LOCATION AND HOSPITAL PROCEED AND TURN I	LEFT JOIN N2 PASS MT. A NCH PROCEED PASS NO	N PROCEED AND PASS IBISI LOCATION PROCEED AND PASS AYLIFF PASS MT. FRERE. THERE ARE DROP OFFS, PASS QUMBU. BITH CREST CROSS UMTATA BRIDGE PROCEED AND TURN RIGHT. UTE.		
12.7	3100LL3100LL00047956 - UMZIMKULU - RIETVLEI				
	PICK-UPS PASS STRAL HOEK BRANCH (DROP-OFF & PICK- KWAZULU AND SLOVAS (DROP-OFFS & PICK-UPS) PROCES MATUGULU BRIDGE, TO MLOZANA (DROP-OFFS & PICK-UPS) & PICK-UPS) PROCEED & CROSS ELUCINGWENI BRIDGE T PICKUPS) PROCEED TO KWANKOSI STOP (DROP-OFFS & P & PICK-UPS) PROCESS AND PASS KWANOBILA SCHOOL & I ERHAWUKA BRANCH TURN RIGHT TAXI RANK AND RETURI	3100LL3100LL00047956 - UMZIMKULU - RIETVLEI FROM UMZIMKHULU TAXI RANK TURN RIGHT JOIN R56 PROCEED AND PASS CLYDESDALE PASS MABHOLIDI BRANCH AND THERE ARE DROP-OFFS & PICK-UPS PASS STRAL HOEK BRANCH (DROP-OFF & PICK-UPS) PROCEED TO ELUTHUMENI THERE ARE (DROP-OFFS & PICK UPS) PROCESS TO KWAZULU AND SLOVAS (DROP-OFFS & PICK-UPS) PROCESS TO DUZE & S. DAMOYI THERE ARE (DROP-OFFS & PICK-UPS) PROCEED AND CROSS MATUGULU BRIDGE, TO MLOZANA (DROP-OFFS & PICK-UPS) PROCEED AND CROSS IBISI LOCATION TO ESIMPINTSHWENI & ESIHLAHLENI (DROP-OFFS & PICK-UPS) PROCEED & CROSS ELUCINGWENI BRIDGE TO KOKSHILL STOP (DROP-OFF & PICKUPS) PROCEED TO KWANKOSI STOP (DROP-OFF & PICK-UPS) PROCEED TO KWANKOSI STOP (DROP-OFF & PICK-UPS) PROCEED TO KWANKOSI STOP (DROP-OFFS & PICK-UPS) PROCESS AND PASS KWANOBILA SCHOOL & RIETVLEI J.S.S. PROCEED AND CROSS DONKERHOEK BRIDGE & PASS BRIDGE PASS ERHAWUKA BRANCH TURN RIGHT TAXI RANK AND RETURN ON THE SAME ROUTE.			
400	TO LOCAL DATA OF CORPORATION AND THE PROPERTY OF THE PROPERTY	LIDALI EET JOINI DES DOC	OFFE AND DACC CARICORDOOK STATION DEGCEED AND DACC AND		

3100Ll3100O500047954 - FROM UMZIMKHULU TAXI RANK TURN LEFT JOIN R56 PROCEED AND PASS CARISBROOK STATION PROCEED AND PASS AND HOPEWELL BRANCH AND TURN LEFT JOIN MARGARET STREET PASS IXOPO HIGH SCHOOL PROCEED AND PASS KFC AND TURN RIGHT TO IXOPO TAXI RANK AND RETURN ONTHE ROUTE.

N.B:THERE ARE PICK-UPS AND DROP-OFFS ALONG THE WAY.



LGKZNG43-2023-JAN

	SASA	Province of KwaZulu-Natal		REGION: ALL	
1)	Application Nun	nber: APP0149335	2)	Gazette Number: LGKZNG43-2023-JAN	
3)	Applicant: SIKH. ID NO. 56012907 Association: NO.		4)	Applicant Address: PO BOX 436 NQUTHU	
5)		e Holder: NOT APPLICABLE	6)	3135  Existing Licence Holder Address: NOT APPLICABLE	
7)	Type of applicat	tion: NEW OPERATING LICENCE	ο\	Operating Licence Number: NOTAVAILABLE	
7) 9)	Vehicle Type: M		8) 10)	1 X 15 (SEATED) + 0 (STANDING)	
11)	Region: UMZINY		,	- (- )	
12.1		0047658 - NQUTHU TO DUNDEE	CTORIA ST	REET. RIGHT INTO SMITH STREET INTO DUNDEE TAXI RANK AND	
	RETURN TO NQ	UTHU ALONG THE FORWARD ROUTE IN REVERSE.			
12.2	FROM NQUTHU ALONG THE FOV	WARD ROUTE IN REVERSE.	INTO P16/	3 TO P32 KWABALOYI QHUDENI AND RETURN TO NQUTHU WITH	
12.3		10047665 - SIBONGILE TO NQUTU LE ALONG L1993 INTO R68 AND PROCEED INTO NQUTHU	TAXI RANK	AND RETURN.	
12.4		0047666 - MABULULWANE TO NQUTU WANE SUB TAXI RANK INTO AND ALONG D1297 INTO R68	AND PRO	CEED TO NQUTHU TAXI RANK AND RETURN.	
12.5	2207GY2207GY0	0047672 - ZICOLE TO NQUTU THA TRADING STORE INTO AND ALONG D1347,RIGHT INT		PROCEED TO NQUTHU TAXI RANK AND RETURN ALONG THE	
12.6			ND PROCE	EED TO NQUTHU TAXI RANK AND RETURN ALONG THE FORWARD	
12.7	2207GY2207GY0	00047674 - SILUTSHANA TO NQUTU ANA SUB RANK INTO AND ALONG R68 TO NQUTHU TAXI R.	ANK AND F	RETURN ALONG THE FORWARD ROUTE IN RESERVE	
12.8		00047675 - HLATHI DAM TO NQUTU AM SUB RANK INTO AND ALONG R68 TO NQUTHU TAXI RA	ANK AND F	EETURN ALONG THE FORWARD ROUTE IN RESERVE.	
12.9			68 AND PR	OCEED TO NQUTHU TAXI RANK AND RETURN ALONG THE	
12.10			AND PROC	EED TO NQUTHU TAXI RANK AND RETURN ALONG THE FORWARD	
12.11		0050375 - MABULULWANE TO NQUTU WANE SUB TAXI RANK INTO AND ALONG D1297 INTO R68	AND PRO	CEED TO NQUTHU TAXI RANK AND RETURN.	
12.12		10050409 - HLAZAKAZI TO NQUTHO ZI SUB TAXI RANK INTO AND ALONG D1362, INTO R68 ANI	D PROCEE	D TO NQUTHU TAXI RANK AND RETURN.	
12.13	2207GY2207GY0 FROM MBOKOD	0050410 - MBOKODWENI TO NQUTU WE TO NQUTHU INTO AND ALONG L1992, INTO R68 PROC	EED TO NO	QUTHU TAXI RANK AND RETURN.	
12.14		0050411 - GRACE SUB TO NQUTU UB RANK INTO AND ALONG P53 TO NQUTHU TAXI RANK A	ND RETU	RN.	
12.15		0050412 - GRACE SUB TO NZIMANDE UB RANK, INTO AND ALONG P54, INTO R34, RIGHT INTO P	251 AND P	ROCEED TO NZIMANDE MINE AND RETURN.	
12.16		0050413 - GRACE SUB TO NZIMANDE UB RANK, INTO AND ALONG P54, INTO R34, RIGHT INTO P	251 AND P	ROCEED TO NZIMANDE MINE AND RETURN.	
12.17		0050414 - GRACE SUB TO MONDLO UB RANK TO MONDLO ALONG P411 AND RETURN.			
12.18	FROM GRACE S	0050415 - GRACE SUB TO DUNDEE UB RANK TO DUNDEE, INTO AND ALONG P54, LEFT INTO A HE DUNDEE TAXI RANK AND RETURN.	AND ALON	G P34-2, INTO P33 INTO VICTORIA STREET, RIGHT INTO SMITH	
12.19	FROM GRACE S	2207GY2207GY00050416 - GRACE SUB TO VRYHEID FROM GRACE SUB RANK TO VRYHEID, INTO AND ALONG P54, RIGHT INTO AND ALONG P34-2, INTO KERK -CHURCH STREET, TO THE VRYHEID TAXI RANK AND RETURN,			
12.20	FROM GRACE S	2207GY2207GY00050417 - GRACE SUB TO KINGSLEY FROM GRACE SUB RANK TO KINGSLEY, INTO AND ALONG P54 TO BLOODRIVER, LEFT INTO P34-2, INTO P33, LEFT INTO KINGSLEY, INTO AN APPROVED TAXI RANK AND RETURN.			
12.21		0050418 - GRACE SUB TO UTRECHT UB TAXI RANK, INTO AND ALONG P54, INTO R34 (P41), AN	D PROCEE	ED TO UTRECHT, LEFT INTO UTRECHT TAXI RANK AND RETURN.	
12.22	FROM NQUTHU	0047659 - NQUTU TO NONDWENI TAXI RANK TO NONDWENI TAXI RANK ALONG MAIN ROAD G DOWN PASSENGERS EN ROUTE.	) (P36-2 AN	ID RETURN ALONG THE FORWARD ROUTE IN REVERSE.(PICKING	
12.23	FROM NQUTHU	0047669 - NQUTHU TO EMONDLO TO EMONDLO TAXI RANK ALONG P54,TURN OFF AT MASC TURN ALONG THE FORWARD ROUTE IN REVERSE.	ONDO CRO	SSING WHICH BECOMES R9 PICKING UP AND DROPPING OFF EN	
12.24	FROM NONDWE	EED INTO AND ALONG EAST STREET, LEFT INTO CHURCH		IDLO - VRYHEID ROAD CROSSING WHICH IS R17, TURN LEFT INTO ND TURN LEFT INTO VRYHEID TAXI RANK AND RETURN ALONG	



LGKZNG43-2023-JAN

1)	Application Number: APP0149336	2)	Gazette Number: LGKZNG43-2023-JAN	
3)	Applicant: MA SHEZI ID NO. 7009205316080 Association: NQUTHU DISTRICT PIONEERS TAXI ASSOC.		Applicant Address: PO. BOX 436 NQUTHU KWAZULU NATAL	
5)	Existing Licence Holder: NOT APPLICABLE ID NO. NOT APPLICABLE	6)	3135 Existing Licence Holder Address: NOT APPLICABLE	
7)	Type of application: NEW OPERATING LICENCE	8)	Operating Licence Number: NOTAVAILABLE	
9)	Vehicle Type: MINIBUS	10)	1 X 14 (SEATED) + 0 (STANDING)	
11)	Region: UMZINYATHI	-,		
12.1	2207GY2207BP10047658 - NQUTHU TO DUNDEE	,		
	FROM NOUTHU TAXI RANK, INTO P36/2 INTO R68, LEFT INTO R33 INTO VICT RETURN TO NOUTHU ALONG THE FORWARD ROUTE IN REVERSE.	ORIA ST	REET, RIGHT INTO SMITH STREET INTO DUNDEE TAXI RANK AND	
12.2	2207GY2207GY00047664 - NQUTU TO QHUDENI FROM NQUTHU TAXI RANK INTO AND ALONG R68 AND AND TURN RIGHT IN ALONG THE FOWARD ROUTE IN REVERSE.	ITO P16/	3 TO P32 KWABALOYI QHUDENI AND RETURN TO NQUTHU WITH	
12.3	2207GY2207GY00047665 - SIBONGILE TO NQUTU FROM SIBONGILE ALONG L1993 INTO R68 AND PROCEED INTO NQUTHU TA	XI RANK	AND RETURN.	
12.4	2207GY2207GY00047666 - MABULULWANE TO NQUTU FROM MABULULWANE SUB TAXI RANK INTO AND ALONG D1297 INTO R68 A	ND PRO	CEED TO NQUTHU TAXI RANK AND RETURN.	
12.5	2207GY2207GY00047672 - ZICOLE TO NQUTU FROM KWAMBATHA TRADING STORE INTO AND ALONG D1347,RIGHT INTO FORWARD ROUTE IN REVERSE.	P54 AND	PROCEED TO NQUTHU TAXI RANK AND RETURN ALONG THE	
12.6	2207GY2207GY00047673 - ST. AUGUSTINE TO NQUTU FROM AUGUSTINE'S SCHOOL INTO AND ALONG D1361,RIGHT INTO R68 AND ROUTE IN RESERVE.	) PROCE	EED TO NQUTHU TAXI RANK AND RETURN ALONG THE FORWARD	
12.7	2207GY2207GY00047674 - SILUTSHANA TO NQUTU FROM SILUTSHANA SUB RANK INTO AND ALONG R68 TO NQUTHU TAXI RAN	NK AND F	RETURN ALONG THE FORWARD ROUTE IN RESERVE	
12.8	2207GY2207GY00047675 - HLATHI DAM TO NQUTU FROM HLATHI DAM SUB RANK INTO AND ALONG R68 TO NQUTHU TAXI RAN	IK AND R	ETURN ALONG THE FORWARD ROUTE IN RESERVE.	
12.9	2207GY2207GY00047676 - ISANDLWANA TO NQUTHU FROM ISANDLWANA SUB RANK INTO AND ALONG P58,TURN LEFT INTO R68 FORWARD ROUTE IN REVERSE.	AND PR	OCEED TO NQUTHU TAXI RANK AND RETURN ALONG THE	
12.10	2207GY2207GY00047678 - NCEPHENI TO NQUTU FROM NCEPHENI SUB TAXI RANK INTO AND ALONG P58,TURN INTO R68 AN ROUTE IN RESERVE.	D PROC	EED TO NQUTHU TAXI RANK AND RETURN ALONG THE FORWARD	
12.11	2207GY2207GY00050375 - MABULULWANE TO NQUTU FROM MABULULWANE SUB TAXI RANK INTO AND ALONG D1297 INTO R68 A	ND PRO	CEED TO NQUTHU TAXI RANK AND RETURN.	
12.12	2207GY2207GY00050409 - HLAZAKAZI TO NQUTHO FROM HLAZAKAZI SUB TAXI RANK INTO AND ALONG D1362, INTO R68 AND F	PROCEE	D TO NQUTHU TAXI RANK AND RETURN.	
12.13	2207GY2207GY00050410 - MBOKODWENI TO NQUTU FROM MBOKODWE TO NQUTHU INTO AND ALONG L1992, INTO R68 PROCES	ED TO NO	QUTHU TAXI RANK AND RETURN.	
12.14	2207GY2207GY00050411 - GRACE SUB TO NQUTU FROM GRACE SUB RANK INTO AND ALONG P53 TO NQUTHU TAXI RANK AN	D RETUI	RN.	
12.15	2207GY2207GY00050412 - GRACE SUB TO NZIMANDE FROM GRACE SUB RANK, INTO AND ALONG P54, INTO R34, RIGHT INTO P25	1 AND P	ROCEED TO NZIMANDE MINE AND RETURN.	
12.16	2207GY2207GY00050413 - GRACE SUB TO NZIMANDE FROM GRACE SUB RANK, INTO AND ALONG P54, INTO R34, RIGHT INTO P25	1 AND P	ROCEED TO NZIMANDE MINE AND RETURN.	
12.17	2207GY2207GY00050414 - GRACE SUB TO MONDLO FROM GRACE SUB RANK TO MONDLO ALONG P411 AND RETURN.			
12.18	2207GY2207GY00050415 - GRACE SUB TO DUNDEE FROM GRACE SUB RANK TO DUNDEE, INTO AND ALONG P54, LEFT INTO AN STREET, INTO THE DUNDEE TAXI RANK AND RETURN.	ID ALON	G P34-2, INTO P33 INTO VICTORIA STREET, RIGHT INTO SMITH	
12.19	2207GY2207GY00050416 - GRACE SUB TO VRYHEID FROM GRACE SUB RANK TO VRYHEID, INTO AND ALONG P54, RIGHT INTO ARANK AND RETURN,	AND ALO	NG P34-2, INTO KERK –CHURCH STREET, TO THE VRYHEID TAXI	
12.20	2207GY2207GY00050417 - GRACE SUB TO KINGSLEY FROM GRACE SUB RANK TO KINGSLEY, INTO AND ALONG P54 TO BLOODRI APPROVED TAXI RANK AND RETURN.	VER, LE	FT INTO P34-2, INTO P33, LEFT INTO KINGSLEY, INTO AN	
12.21	2207GY2207GY00050418 - GRACE SUB TO UTRECHT FROM GRACE SUB TAXI RANK, INTO AND ALONG P54, INTO R34 (P41), AND	PROCEE	D TO UTRECHT, LEFT INTO UTRECHT TAXI RANK AND RETURN.	
12.22	FROM GRACE SUB TAXI RANK, INTO AND ALONG P54, INTO R34 (P41), AND PROCEED TO UTRECHT, LEFT INTO UTRECHT TAXI RANK AND RETURN.  2207GY2207J510047659 - NQUTU TO NONDWENI FROM NQUTHU TAXI RANK TO NONDWENI TAXI RANK ALONG MAIN ROAD (P36-2 AND RETURN ALONG THE FORWARD ROUTE IN REVERSE.(PICKING UP AND SETTING DOWN PASSENGERS EN ROUTE.			
12.23	2207GY2207J510047669 - NQUTHU TO EMONDLO FROM NQUTHU TO EMONDLO TAXI RANK ALONG P54,TURN OFF AT MASON ROUTE AND RETURN ALONG THE FORWARD ROUTE IN REVERSE.	IDO CRO	SSING WHICH BECOMES R9 PICKING UP AND DROPPING OFF EN	



LGKZNG43-2023-JAN REGION: ALL

12.24

2207J52207J500047660 - NONDWENI TO VRYHEID
FROM NONDWENI INTO ALONG P63-2,LEFT INTO R48(P59-4) AND PROCEED TO MONDLO - VRYHEID ROAD CROSSING WHICH IS R17, TURN LEFT INTO
R34 AND PROCEED INTO AND ALONG EAST STREET,LEFT INTO CHURCH STREET AND TURN LEFT INTO VRYHEID TAXI RANK AND RETURN ALONG
FORWARD ROUTE IN RESERVE.



LGKZNG43-2023-JAN

Applicant: MA SHEZI ID NO. 7002002316080 Association: NOUTHU DISTRICT PIONEERS TAXI ASSOC.  \$\frac{1}{2}\text{DISCAPPROPRIOR MEDICAL PROPRIETS AND ASSOC.}  \$\frac{1}{2}\text{DISCAPPROPRIOR MEDICAL PROPRIETS AND ASSOC.}  \$\frac{1}{2}\text{DISCAPPROPRIOR MEDICAL PROPRIETS AND ASSOC.}  \$\frac{1}{2}\text{DISCAPPROPRIOR MEDICAL PROPRIETS AND ASSOC.}  \$\frac{1}{2}\text{DISCAPPROPRIOR MEDICAL PROPRIETS AND ASSOC.}  \$\frac{1}{2}\text{DISCAPPROPRIOR MEDICAL PROPRIETS AND ASSOC.}  \$\frac{1}{2}\text{DISCAPPROPRIOR MEDICAL PROPRIETS AND ASSOC.}  \$\frac{1}{2}\text{DISCAPPROPRIOR MEDICAL PROPRIETS AND ASSOC.}  \$\frac{1}{2}\text{DISCAPPROPRIOR MEDICAL PROPRIETS AND ASSOC.}  \$\frac{1}{2}\text{DISCAPPROPRIOR MEDICAL PROPRIETS AND ASSOC.}  \$\frac{1}{2}\text{DISCAPPROPRIOR MEDICAL PROPRIETS AND ASSOC.}  \$\frac{1}{2}\text{DISCAPPROPRIOR MEDICAL PROPRIETS AND ASSOC.}  \$\frac{1}{2}\text{DISCAPPROPRIOR MEDICAL PROPRIETS AND ASSOC.}  \$\frac{1}{2}\text{DISCAPPROPRIOR MEDICAL PROPRIETS AND ASSOC.}  \$\frac{1}{2}\text{DISCAPPROPRIOR MEDICAL PROPRIETS AND ASSOC.}  \$\frac{1}{2}\text{DISCAPPROPRIOR MEDICAL PROPRIETS AND ASSOC.}  \$\frac{1}{2}\text{DISCAPPROPRIOR MEDICAL PROPRIETS AND ASSOC.}  \$\frac{1}{2}\text{DISCAPPROPRIOR MEDICAL PROPRIETS AND ASSOC.}  \$\frac{1}{2}\text{DISCAPPROPRIOR MEDICAL PROPRIETS AND ASSOC.}  \$\frac{1}{2}\text{DISCAPPROPRIOR MEDICAL PROPRIETS AND ASSOC.}  \$\frac{1}{2}\text{DISCAPPROPRIOR MEDICAL PROPRIETS AND ASSOC.}  \$\frac{1}{2}\text{DISCAPPROPRIOR MEDICAL PROPRIETS AND ASSOC.}  \$\frac{1}{2}\text{DISCAPPROPRIOR MEDICAL PROPRIETS AND ASSOC.}  \$\frac{1}{2}\text{DISCAPPROPRIOR MEDICAL PROPRIETS AND ASSOC.}  \$\frac{1}{2}\text{DISCAPPROPRIOR MEDICAL PROPRIETS AND ASSOC.}  \$\frac{1}{2}\text{DISCAPPROPRIOR MEDICAL PROPRIETS AND ASSOC.}  \$\frac{1}{2}\text{DISCAPPROPRIOR MEDICAL PROPRIETS AND ASSOC.}  \$\frac{1}{2}\text{DISCAPPROPRIOR MEDICAL PROPRIETS AND ASSOC.}  \$\frac{1}{2}\text{DISCAPPROPROPRIETS AND ASSOC.}  \$\frac{1}{2}\text{DISCAPPROPROPRIETS AND ASSOC.}  \$\frac{1}{2}\text{DISCAPPROPROPRIETS AND ASSOC.}  \$\frac{1}\te						
DI NO. 70952031600 Association NOUTHU DISTRICT PIONEERS TAXI ASSOC.  NOUTHU DISTRICT PIONEERS TAXI ASSOC.  NOUTHU DISTRICT PIONEERS TAXI ASSOC.  NOUTHU DISTRICT PIONEERS TAXI ASSOC.  POR STATE OF THE PIONEERS TAXI ASSOC.  NOUTHU TAXI ASSOCIATION OF THE PIONEERS TAXI ASSOCIATION OF THE PIONESS TO THE PIONESS TO THE PIONESS TAXI ASSOCIATION OF THE PIONESS TO THE PIO	1)		•			
59. Existing Licence Holder: NOT APPLICABLE 1D NO. NOT APPLICABLE 1D NO. NOT APPLICABLE 2007 VERIFICATION NEW OPERATING LICENCE 2007 VERIFICATION 2007 VERIF	3)	ID NO. 7009205316080	4)	PO. BOX 436 NQUTHU		
9) Vehicle Type: MINIBUS 10) 1 X 15 (SEATED) + 0 (STANDING) Region: UMZINYATHI 11 20070/22079 1004768 - NOUTHU TO DUNDEE FROM NOUTHU TAXI FIANK, INTO PISSE INTO RIB, LEFT INTO RIS INTO VICTORIA STREET, RIGHT INTO SMITH STREET INTO DUNDEE TAXI RANK AND RETURN TO ROUTHU TAXI FIANK INTO PISSE INTO RIB, LEFT INTO RIS INTO VICTORIA STREET, RIGHT INTO SMITH STREET INTO DUNDEE TAXI RANK AND RETURN TO NOUTHU TAXI RANK TO AND ALONG R88 AND AND TURN RIGHT INTO PIS6 TO PS2 KWABALOYI CHUDENI AND RETURN TO NOUTHU WITH ALONG THE FORWARD ROUTE IN REVERSE. 22070/22070/20070/000768 - SREDORALE TO NOUTH PROCEED TO NOUTHU TAXI RANK AND RETURN. 22070/22070/20070/000768 - SREDORALE TO NOUTH OR AND ALONG DIS97 INTO R88 AND PROCEED TO NOUTHU TAXI RANK AND RETURN. 22070/22070/20070/0007678 - MARILLAL WANE TO NOUTU FROM MANUAL WANE STAND AND ALONG DIS97 INTO R88 AND PROCEED TO NOUTHU TAXI RANK AND RETURN ALONG THE FROM WANDAMABHA TARTADING STORE INTO AND ALONG DIS97. RIGHT INTO PS4 AND PROCEED TO NOUTHU TAXI RANK AND RETURN ALONG THE FROM WANDAMABHA TARTADING STORE INTO AND ALONG DIS97. RIGHT INTO R88 AND PROCEED TO NOUTHU TAXI RANK AND RETURN ALONG THE FORWARD ROUTE IN RESERVE 22070/22070/20070/0007675 - ALOUSTIAN ALONG DIS97. RIGHT INTO R88 AND PROCEED TO NOUTHU TAXI RANK AND RETURN ALONG THE FORWARD ROUTE IN RESERVE 22070/22070/0007675 - ALUTSHAMA TO NOUTU FROM STANDAM SUB RANK INTO AND ALONG DIS97. RIGHT INTO R88 AND PROCEED TO NOUTHU TAXI RANK AND RETURN ALONG THE FORWARD ROUTE IN RESERVE 22070/22070/0007675 - ALUTSHAMA TO NOUTU FROM STANDAM SUB RANK INTO AND ALONG R88 TO NOUTHU TAXI RANK AND RETURN ALONG THE FORWARD ROUTE IN RESERVE 22070/22070/0007675 - ALUTSHAMA TO NOUTU FROM STANDAM SUB RANK INTO AND ALONG R88 TO NOUTHU TAXI RANK AND RETURN ALONG THE FORWARD ROUTE IN RESERVE 22070/22070/0007675 - ARBILLUL WANDE TO NOUTHU TAXI RANK AND RETURN ALONG THE FORWARD ROUTE IN RESERVE 22070/22070/0007675 - ARBILLUL WANDE TO NOUTHU TAXI RANK AND RETURN ALONG THE FORM SRADE WAS AND STANDAM SUB RANK INTO AND ALONG PSS, TURN INTO R88 AND P	5)		6)	Existing Licence Holder Address:		
9) Vehicle Type: MINIBUS 10) 1 X 15 (SEATED) + 0 (STANDING) Region: UMZINYATHI 11 20070/22079 1004768 - NOUTHU TO DUNDEE FROM NOUTHU TAXI FIANK, INTO PISSE INTO RIB, LEFT INTO RIS INTO VICTORIA STREET, RIGHT INTO SMITH STREET INTO DUNDEE TAXI RANK AND RETURN TO ROUTHU TAXI FIANK INTO PISSE INTO RIB, LEFT INTO RIS INTO VICTORIA STREET, RIGHT INTO SMITH STREET INTO DUNDEE TAXI RANK AND RETURN TO NOUTHU TAXI RANK TO AND ALONG R88 AND AND TURN RIGHT INTO PIS6 TO PS2 KWABALOYI CHUDENI AND RETURN TO NOUTHU WITH ALONG THE FORWARD ROUTE IN REVERSE. 22070/22070/20070/000768 - SREDORALE TO NOUTH PROCEED TO NOUTHU TAXI RANK AND RETURN. 22070/22070/20070/000768 - SREDORALE TO NOUTH OR AND ALONG DIS97 INTO R88 AND PROCEED TO NOUTHU TAXI RANK AND RETURN. 22070/22070/20070/0007678 - MARILLAL WANE TO NOUTU FROM MANUAL WANE STAND AND ALONG DIS97 INTO R88 AND PROCEED TO NOUTHU TAXI RANK AND RETURN ALONG THE FROM WANDAMABHA TARTADING STORE INTO AND ALONG DIS97. RIGHT INTO PS4 AND PROCEED TO NOUTHU TAXI RANK AND RETURN ALONG THE FROM WANDAMABHA TARTADING STORE INTO AND ALONG DIS97. RIGHT INTO R88 AND PROCEED TO NOUTHU TAXI RANK AND RETURN ALONG THE FORWARD ROUTE IN RESERVE 22070/22070/20070/0007675 - ALOUSTIAN ALONG DIS97. RIGHT INTO R88 AND PROCEED TO NOUTHU TAXI RANK AND RETURN ALONG THE FORWARD ROUTE IN RESERVE 22070/22070/0007675 - ALUTSHAMA TO NOUTU FROM STANDAM SUB RANK INTO AND ALONG DIS97. RIGHT INTO R88 AND PROCEED TO NOUTHU TAXI RANK AND RETURN ALONG THE FORWARD ROUTE IN RESERVE 22070/22070/0007675 - ALUTSHAMA TO NOUTU FROM STANDAM SUB RANK INTO AND ALONG R88 TO NOUTHU TAXI RANK AND RETURN ALONG THE FORWARD ROUTE IN RESERVE 22070/22070/0007675 - ALUTSHAMA TO NOUTU FROM STANDAM SUB RANK INTO AND ALONG R88 TO NOUTHU TAXI RANK AND RETURN ALONG THE FORWARD ROUTE IN RESERVE 22070/22070/0007675 - ARBILLUL WANDE TO NOUTHU TAXI RANK AND RETURN ALONG THE FORWARD ROUTE IN RESERVE 22070/22070/0007675 - ARBILLUL WANDE TO NOUTHU TAXI RANK AND RETURN ALONG THE FORM SRADE WAS AND STANDAM SUB RANK INTO AND ALONG PSS, TURN INTO R88 AND P	7)	Type of application: NEW OPERATING LICENCE	8)	Operating Licence Number: NOTAVAILABLE		
11) Region: UMZINYATHI 12.1 2207GY2207BY0004768 - NOUTHU TO DUNDEE FROM NOUTHU TAXI RANK, INTO PA92 INTO R08, LEFT INTO R33 INTO VICTORIA STREET, RIGHT INTO SMITH STREET INTO DUNDEE TAXI RANK AND RETURN TO NOUTHU ALONG THE FORWARD DUDY PROM NOUTHU TAXI RANK INTO AND ALONG R68 AND AND TURN RIGHT INTO P163 TO P32 KWABALOYI CHUDENI AND RETURN TO NOUTHU ALONG THE FORWARD DUDY PROM NOUTHU TAXI RANK INTO AND ALONG R68 AND AND TURN RIGHT INTO P163 TO P32 KWABALOYI CHUDENI AND RETURN TO NOUTHU WITH PROM NOUTHU TAXI RANK INTO AND ALONG THE AND AND TURN RIGHT INTO P163 TO P32 KWABALOYI CHUDENI AND RETURN TO NOUTHU WITH PROM SIGNASILE ALONG L1938 INTO R88 AND PROCEED INTO NOUTHU TAXI RANK AND RETURN. PROM SIGNASILE ALONG L1938 INTO R88 AND PROCEED INTO NOUTHU TAXI RANK AND RETURN. PROM MARBULLUWANE SUB TAXI RANK INTO AND ALONG D1327 INTO R88 AND PROCEED TO NOUTHU TAXI RANK AND RETURN ALONG THE PROM MARBULLUWANE SUB TAXI RANK INTO AND ALONG D1327 INTO R88 AND PROCEED TO NOUTHU TAXI RANK AND RETURN ALONG THE PROM KINGAUSTINES SOFTON TO NOUTHU TAXI RANK AND RETURN ALONG THE PROM KINGAUSTINES SOFTON INTO AND ALONG D1361, RIGHT INTO P34 AND PROCEED TO NOUTHU TAXI RANK AND RETURN ALONG THE PROM MARBULLUWANE SUB STAXI RANK AND ALONG D1361, RIGHT INTO R88 AND PROCEED TO NOUTHU TAXI RANK AND RETURN ALONG THE PROM MARBULLUWANE SUB RANK INTO AND ALONG D1361, RIGHT INTO R88 AND PROCEED TO NOUTHU TAXI RANK AND RETURN ALONG THE PORWARD PROM MARBULLUWANE SUB RANK INTO AND ALONG D1361, RIGHT INTO R88 AND PROCEED TO NOUTHU TAXI RANK AND RETURN ALONG THE RESERVE  2207GY2207GY000067873 - FILATHI DAM TO NOUTU PROM MARBULLUWANE SUB RANK INTO AND ALONG D1861 TO NOUTHU TAXI RANK AND RETURN ALONG THE FORWARD PROM MARBULLUWANE SUB RANK INTO AND ALONG P36 TURN INTO R88 AND PROCEED TO NOUTHU TAXI RANK AND RETURN ALONG THE FORWARD PROM PACES OF A RANK INTO AND ALONG P36 TURN INTO R88 AND PROCEED TO NOUTHU TAXI RANK AND RETURN ALONG THE FORWARD PROM PACES WORK AND A RANK INTO AND ALONG P36 TURN INTO R88 AND PROCEED TO NOUTHU TAXI RANK AND RETURN ALON		2	•			
FOOL NOUTHU DAY, PANK, INTO PISSE INTO RISK, LEFT INTO FOSI INTO VICTORIA STREET, RIGHT INTO SMITH STREET INTO DUNDEE TAXI RANK AND RETURN TO NOUTHU ALONG THE FORWARD ROUTE IN REVERSE.  2000 AND CONTROL OF THE FOWARD ROUTE IN RESERVE.  2000 AND CONTROL OF THE FOWARD ROUTE IN RESERVE.  2000 AND CONTROL OF THE FOWARD ROUTE IN RESERVE.  2000 AND CONTROL OF THE FOWARD ROUTE IN RESERVE.  2000 AND CONTROL OF THE FOWARD ROUTE IN RESERVE.  2000 AND CONTROL OF THE FOWARD ROUTE IN RESERVE.  2000 AND CONTROL OF THE FOWARD ROUTE IN RESERVE.  2000 AND CONTROL OF THE FOWARD ROUTE IN RESERVE.  2000 AND CONTROL OF THE FOWARD ROUTE IN RESERVE.  2000 AND CONTROL OF THE FOWARD ROUTE IN RESERVE.  2000 AND CONTROL OF THE FOWARD ROUTE IN RESERVE.  2000 AND CONTROL OF THE FOWARD ROUTE IN RESERVE.  2000 AND CONTROL OF THE FOWARD ROUTE IN RESERVE.  2000 AND CONTROL OF THE FOWARD ROUTE IN RESERVE.  2000 AND CONTROL OF THE FOWARD ROUTE IN RESERVE.  2000 AND CONTROL OF THE FOWARD ROUTE IN RESERVE.  2000 AND CONTROL OF THE FOWARD ROUTE IN RESERVE.  2000 AND C	11)		,			
RETURN TO NOUTHU ALONG THE FORWARD ROUTE IN REVERSE.  22070792070700007895 - NOUTH TO AUDIEN IN PREVENSE.  2207079207070007895 - SIBONGILE TO NOUTH PROMISED THE FORWARD AUDIEN IN PROMISED THE FORWARD AUDIEN IN PROMISED THE FORWARD AUDIEN IN PROMISED THE FORWARD AUDIEN IN PROMISED THE STANDARD AUDIENT AUDIENT THE PROMISED THE FORWARD AUDIENT AUDIENT AUDIENT THE PROMISED THE FORWARD AUDIENTA AUDIENTA AUDIEN	12.1	2207GY2207BP10047658 - NQUTHU TO DUNDEE				
FROM NOUTHU TAXI RANK INTO AND ALONG REB AND AND TURN RIGHT INTO P163 TO P32 KWABALOYI CHUDENI AND RETURN TO NOUTHU WITH ALONG THE FOWARD BOLTE IN REVERSE.  22076Y22076Y00047695 - SIBONAILE TO NOUTU FROM SIBONAILE TO NOUTU FROM SIBONAILE ALONG L1983 INTO REB AND PROCEED INTO NOUTHU TAXI RANK AND RETURN.  22076Y22076Y00047692 - ZICOLE TO NOUTU FROM MADULUWANE TO NOUTU FROM MADULUWANE SID TAXI RANK INTO AND ALONG D1287 INTO R68 AND PROCEED TO NOUTHU TAXI RANK AND RETURN ALONG THE FORWARD ROUTE IN REVERSE.  12.6 22076Y22076Y00047673 - SILOUSTINE TO NOUTU FROM ALOUSTINES CHEMICAL PROMA SIDE AND PROCEED TO NOUTHU TAXI RANK AND RETURN ALONG THE FORWARD ROUTE IN REVERSE.  12.6 22076Y22076Y00047673 - SILUTSHANA TO NOUTU FROM ALOUSTINES CHEMICAL PROMA SIZE AND PROCEED TO NOUTHU TAXI RANK AND RETURN ALONG THE FORWARD ROUTE IN RESERVE.  12.7 22076Y22076Y00047673 - SILUTSHANA TO NOUTU FROM SIZE AND PROCEED TO NOUTHU TAXI RANK AND RETURN ALONG THE FORWARD ROUTE IN RESERVE.  12.7 22076Y22076Y00047673 - SILUTSHANA TO NOUTU FROM SIZE AND PROCEED TO NOUTHU TAXI RANK AND RETURN ALONG THE FORWARD ROUTE IN RESERVE.  12.8 22076Y22076Y00047673 - SILUTSHANA TO NOUTU FROM SIZE AND PROCEED TO NOUTHU TAXI RANK AND RETURN ALONG THE FORWARD ROUTE IN RESERVE.  12.9 22076Y22076Y00047673 - SILUTSHANA TO NOUTU FROM SIZE AND PROCEED TO NOUTHU TAXI RANK AND RETURN ALONG THE FORWARD ROUTE IN RESERVE.  12.9 22076Y22076Y00047673 - SILUTSHANA TO NOUTU FROM SIZE AND PROCEED TO NOUTHU TAXI RANK AND RETURN ALONG THE FORWARD ROUTE IN RESERVE.  12.9 22076Y22076Y000047673 - SILUTSHANA TO NOUTU FROM SIZE AND PROCEED TO NOUTHU TAXI RANK AND RETURN ALONG THE FORWARD ROUTE IN RESERVE.  12.10 22076Y22076Y000047673 - SILUTSHANA TO NOUTU FROM SIZE AND PROCEED TO NOUTHU TAXI RANK AND RETURN ALONG THE FORWARD ROUTE IN RESERVE.  12.11 22076Y22076Y000067673 - NOETHER TO NOUTU FROM SIZE AND PROCEED TO NOUTHU TAXI RANK AND RETURN TO AND ALONG THE FORWARD ROUTE IN RESERVE.  12.12 22076Y22076Y000067673 - NOETHER TO NOUTU FROM SIZE AND PROCEED TO NOUTHU TAXI RANK AND RE			TORIA ST	REET, RIGHT INTO SMITH STREET INTO DUNDEE TAXI RANK AND		
FROM SIBONGILE ALONG L1983 INTO R88 AND PROCEED INTO NOUTHU TAXI RANK AND RETURN.  FROM MABULULWANE SUB TAXI RANK INTO AND ALONG D1297 INTO R88 AND PROCEED TO NOUTHU TAXI RANK AND RETURN.  FROM MABULULWANE SUB TAXI RANK INTO AND ALONG D1397, RIGHT INTO P54 AND PROCEED TO NOUTHU TAXI RANK AND RETURN ALONG THE FORWARD ROUTE IN REVERSE.  2207GY2207SY00047673 - ST. ALGUSTINE TO NOUTU FROM RUBUSTINES SCHOOL INTO AND ALONG D1347, RIGHT INTO P54 AND PROCEED TO NOUTHU TAXI RANK AND RETURN ALONG THE FORWARD ROUTE IN RESERVE.  12.6 2207GY2207SY00047673 - ST. ALGUSTINE TO NOUTU FROM ALOUSTINES SCHOOL INTO AND ALONG D1361, RIGHT INTO R88 AND PROCEED TO NOUTHU TAXI RANK AND RETURN ALONG THE FORWARD ROUTE IN RESERVE.  12.7 2207GY2207GY00047673 - SILUTSHANA TO NOUTU FROM ALONG THE FORWARD ROUTE IN RESERVE.  12.8 2207GY2207GY00047673 - HLATH DANK INTO AND ALONG R88 TO NOUTHU TAXI RANK AND RETURN ALONG THE FORWARD ROUTE IN RESERVE.  12.9 2207GY2207GY00047673 - SIALDILWANNA TO NOUTHU FAXI RANK AND RETURN ALONG THE FORWARD ROUTE IN RESERVE.  12.9 2207GY2207GY00047673 - INCEPHENI TO NOUTHU FAXI RANK AND RETURN ALONG THE FORWARD ROUTE IN RESERVE.  12.10 2207GY2207GY00047673 - INCEPHENI TO NOUTHU FAXI RANK AND PROCEED TO NOUTHU TAXI RANK AND RETURN ALONG THE FORWARD ROUTE IN RESERVE.  12.10 2207GY2207GY00047673 - INCEPHENI TO NOUTHU FAXI RANK AND PROCEED TO NOUTHU TAXI RANK AND RETURN ALONG THE FORWARD ROUTE IN RESERVE.  12.11 2207GY2207GY00047673 - NCEPHENI TO NOUTHU FROM NECEPHENI ROUTE IN REVERSE.  12.12 2207GY2207GY00047673 - INCEPHENI TO NOUTHU FAXI RANK AND RETURN ALONG THE FORWARD ROUTE IN REVERSE.  12.12 2207GY2207GY00047673 - INCEPHENI TO NOUTHU FAXI RANK AND RETURN ALONG THE FORWARD ROUTE IN REVERSE.  12.12 2207GY2207GY00047673 - INCEPHENI TO NOUTHU FAXI RANK AND RETURN.  12.13 2207GY2207GY00047673 - INCEPHENI TO NOUTHU FAXI RANK AND RETURN.  12.14 2207GY2207GY00047673 - INCEPHENI TO NOUTHU FAXI RANK AND RETURN.  12.15 2207GY2207GY00047673 - INCEPHENI TO NOUTHU FAXI RANK AND RETURN.  12.16 2207GY2207GY00047673 - INCEPHENI	12.2	FROM NQUTHU TAXI RANK INTO AND ALONG R68 AND AND TURN RIGHT I	NTO P16	3 TO P32 KWABALOYI QHUDENI AND RETURN TO NQUTHU WITH		
FROM MABULLIWANE SUB TAX RANK INTO AND ALONG D1297 INTO R88 AND PROCEED TO NOUTHU TAXI RANK AND RETURN.  12.5 20707220707200047672 - ZICOLE TO NOUTU FROM KWAMBATHA TRADING STORE INTO AND ALONG D1347, RIGHT INTO P54 AND PROCEED TO NOUTHU TAXI RANK AND RETURN ALONG THE FORWARD ROUTE IN RESERVE.  12.6 220707220707200047673 - ST. AUGUSTINE TO NOUTU FROM AUGUSTINE'S SCHOOL INTO AND ALONG D1361, RIGHT INTO R88 AND PROCEED TO NOUTHU TAXI RANK AND RETURN ALONG THE FORWARD ROUTE IN RESERVE.  12.7 220707220707200047674 - SILUTSHANA TO NOUTU FROM SILUTSHANA SUB RANK INTO AND ALONG R88 TO NOUTHU TAXI RANK AND RETURN ALONG THE FORWARD ROUTE IN RESERVE.  12.8 220707220707200047674 - SILUTSHANA TO NOUTHU FROM INDEX SERVE.  12.9 2207072207072000476764 - SILUTSHANA TO NOUTHU FROM INDEX SERVE.  12.9 220707220707200047676 - INATIONAL TO NOUTHU FROM INDEX SERVE.  12.9 220707220707200047676 - INATIONAL TO NOUTHU FROM INDEX SERVE.  12.10 220707220707200047676 - INATIONAL TO NOUTHU FROM INDEX SERVE.  12.11 220707220707200047678 - NCEPHENI TO NOUTHU FROM INDEX SERVE.  12.12 220707220707200047678 - NCEPHENI TO NOUTHU FROM INDEX SERVE.  12.13 220707220707200047678 - NCEPHENI TO NOUTHU FROM INDEX SERVE.  12.14 220707220772000047678 - NCEPHENI TO NOUTHU FROM INDEX SERVE.  12.15 220707220707200047678 - NCEPHENI TO NOUTHU FROM MECHINEN SERVE.  12.16 220707220772000047678 - NCEPHENI TO NOUTHU FROM MECHINEN SERVE.  12.17 220707220707200047678 - NCEPHENI TO NOUTHU FROM MECHINEN SERVE.  12.18 220707220772000047678 - NCEPHENI TO NOUTHU FROM MECHINEN SERVE.  12.19 220707220707200047678 - NCEPHENI TO NOUTHU FROM MECHINEN SERVE.  12.10 220707220707200047678 - NCEPHENI TO NOUTHU FROM MECHINEN SERVE.  12.11 220707220707200047678 - NCEPHENI TO NOUTHU FROM MECHINEN SERVE.  12.12 220707220707200047678 - NCEPHENI TO NOUTHU FROM MECHINEN SERVE.  12.11 220707220707200047678 - NCEPHENI TO NOUTHU FROM MECHINEN SERVE.  12.12 2207072207072000476 - NCEPHENI TO NOUTHU FROM MECHINEN SERVE.  12.12 2207072207072000476 - NCEPHENI TO NOUTHU FROM MECHINEN SERVE.  12.1		FROM SIBONGILE ALONG L1993 INTO R68 AND PROCEED INTO NQUTHU TA	AXI RANK	AND RETURN.		
FROM KWAMBATHA TRADING STORE INTO AND ALONG D1347, RIGHT INTO P54 AND PROCEED TO NQUTHU TAXI RANK AND RETURN ALONG THE FORWARD ROUTE IN RESERVE.  2207GY2207GY00047673 - ST. AUGUSTINE TO NQUTU FROM AUGUSTINE'S SCHOOL INTO AND ALONG D1361, RIGHT INTO R68 AND PROCEED TO NQUTHU TAXI RANK AND RETURN ALONG THE FORWARD ROUTE IN RESERVE.  12.7 2207GY2207GY00047674 - SILUTSHANA TO NQUTU FROM SILUTSHANA SUB RANK INTO AND ALONG R68 TO NQUTHU TAXI RANK AND RETURN ALONG THE FORWARD ROUTE IN RESERVE.  12.8 2207GY2207GY000476764 - SILUTSHANA TO NQUTU FROM SILUTSHANA SUB RANK INTO AND ALONG R68 TO NQUTHU TAXI RANK AND RETURN ALONG THE FORWARD ROUTE IN RESERVE.  12.9 2207GY2207GY00047676 - INADIALONG R68 TO NQUTHU TAXI RANK AND RETURN ALONG THE FORWARD ROUTE IN RESERVE.  12.9 2207GY2207GY00047676 - INADIALONG R68 TO NQUTHU TAXI RANK AND RETURN ALONG THE FORWARD ROUTE IN RESERVE.  12.10 2207GY2207GY00047678 - INADIALONG P58, TURN LEFT INTO R68 AND PROCEED TO NQUTHU TAXI RANK AND RETURN ALONG THE FORWARD ROUTE IN RESERVE.  12.11 2207GY2207GY00067678 - NCEPHENI TO NQUTU FROM ROUTE IN RESERVE.  12.12 12207GY2207GY00067678 - NCEPHENI TO NQUTU FROM ROUTE IN RESERVE.  12.13 12207GY2207GY00067678 - NCEPHENI TO NQUTU FROM ROUTE IN RESERVE.  12.14 12207GY2207GY00067678 - NCEPHENI TO NQUTU FROM ROUTE IN RESERVE.  12.15 12 2207GY2207GY00067679 - HAZAKAZI TO NOUTHU TAXI RANK AND RETURN ALONG THE FORWARD ROUTE IN RESERVE.  12.16 12 2207GY2207GY00067679 - HAZAKAZI TO NOUTHU FAXI RANK AND RETURN.  12.17 12 2207GY2207GY00069079 - HAZAKAZI TO NOUTHU FAXI RANK AND RETURN.  12.18 12 2207GY2207GY00069079 - HAZAKAZI TO NOUTHU FAXI RANK AND RETURN.  12.19 12 2207GY2207GY00069079 - HAZAKAZI TO NOUTHU FAXI RANK AND RETURN.  12.19 12 2207GY2207GY00069079 - HAZAKAZI TO NOUTHU FAXI RANK AND RETURN.  12.19 12 2207GY2207GY00069079 - HAZAKAZI TO NOUTHU FAXI RANK AND RETURN.  12.19 12 2207GY2207GY00069079 - HAZAKAZI TO NOUTHU FAXI RANK AND RETURN.  12.19 12 2207GY2207GY00069079 - GRACE SUB TO NOUTHU FAXI RANK AND RETURN.  12.19 12 2207GY2207GY00069079 - GRACE			AND PRO	CEED TO NQUTHU TAXI RANK AND RETURN.		
FROM AUGUSTINE'S SCHOOL INTO AND ALONG D1361,RIGHT INTO R68 AND PROCEED TO NOUTHU TAXI RANK AND RETURN ALONG THE FORWARD ROUTE IN RESERVE  2207GY2207GY00047674 - SILUTSHANA TO NOUTU FROM SILUTSHANA SUB RANK INTO AND ALONG R68 TO NOUTHU TAXI RANK AND RETURN ALONG THE FORWARD ROUTE IN RESERVE  12.8 2207GY2207GY00047675 - HLATHI DAM TO NOUTU FROM HLATHI DAM SUB RANK INTO AND ALONG R68 TO NOUTHU TAXI RANK AND RETURN ALONG THE FORWARD ROUTE IN RESERVE.  12.9 2207GY2207GY00047676 - ISANDLIWANA TO NOUTHU FROM INSANDLIWANA SUB RANK INTO AND ALONG R68 TO NOUTHU TAXI RANK AND RETURN ALONG THE FORWARD ROUTE IN RESERVE.  12.10 2207GY2207GY00047678 - NOEPHENI TO NOUTU FROM NOEPHENI SUB TAXI RANK INTO AND ALONG P58, TURN INTO R68 AND PROCEED TO NOUTHU TAXI RANK AND RETURN ALONG THE FORWARD ROUTE IN REVERSE.  12.11 2207GY2207GY00050375 - MABULULWANE TO NOUTU FROM NOEPHENI SUB TAXI RANK INTO AND ALONG D1297 INTO R68 AND PROCEED TO NOUTHU TAXI RANK AND RETURN ALONG THE FORWARD ROUTE IN REVERSE.  12.12 2207GY2207GY00050375 - MABULULWANE TO NOUTU FROM MABULULWANE SUB TAXI RANK INTO AND ALONG D1297 INTO R68 AND PROCEED TO NOUTHU TAXI RANK AND RETURN.  12.12 2207GY2207GY0005049 - HLAZAKAZI TO NOUTHO FROM MEDICADOWN INTO AND ALONG D1362, INTO R68 AND PROCEED TO NOUTHU TAXI RANK AND RETURN.  12.13 2207GY2207GY0005049 - HLAZAKAZI TO NOUTHO FROM MEDICADOWN TO NOUTHU INTO AND ALONG L1992, INTO R68 PROCEED TO NOUTHU TAXI RANK AND RETURN.  12.14 2207GY2207GY0005041 - GRACE SUB TO NOUTHU TAXI RANK AND RETURN.  12.15 2207GY2207GY0005041 - GRACE SUB TO NOUTHU TAXI RANK AND RETURN.  12.16 2207GY2207GY0005041 - GRACE SUB TO NOUTHO TAXI RANK AND RETURN.  12.17 PROM GRACE SUB RANK, INTO AND ALONG P54, INTO R34, RIGHT INTO P251 AND PROCEED TO NZIMANDE MINE AND RETURN.  12.18 2207GY2207GY0005041 - GRACE SUB TO NZIMANDE FROM GRACE SUB RANK, INTO AND ALONG P54, INTO R34, RIGHT INTO AND ALONG P34-2, INTO KERK -CHURCH STREET, TO THE VRYHEID TAXI RANK AND RETURN.  12.18 2207GY2207GY00050413 - GRACE SUB TO NOUNDE FROM GRACE SUB RANK, INTO AND ALONG P54,	12.5	FROM KWAMBATHA TRADING STORE INTO AND ALONG D1347, RIGHT INTO	) P54 AND	PROCEED TO NQUTHU TAXI RANK AND RETURN ALONG THE		
FROM SILUTISHANA SUB RANK INTO AND ALONG R68 TO NQUTHU TAXI RANK AND RETURN ALONG THE FORWARD ROUTE IN RESERVE  2207GY222OTGY00047675 - HLATHI DAM TO NQUTU FROM HLATHI DAM SUB RANK INTO AND ALONG R68 TO NQUTHU TAXI RANK AND RETURN ALONG THE FORWARD ROUTE IN RESERVE.  2207GY222OTGY00047676 - ISANDLWANA TO NQUTHU PROM ISANDLWANA SUB RANK INTO AND ALONG PS8, TURN LEFT INTO R68 AND PROCEED TO NQUTHU TAXI RANK AND RETURN ALONG THE FORWARD ROUTE IN REVERSE.  12-10  2207GY222OTGY00047678 - NOEPHENI TO NQUTU FROM NCEPHENI SUB TAXI RANK INTO AND ALONG PS8, TURN INTO R68 AND PROCEED TO NQUTHU TAXI RANK AND RETURN ALONG THE FORWARD ROUTE IN RESERVE.  12-11  2207GY2207GY00050375 - MABULULWANE TO NQUTU FROM MABULULWANE SUB TAXI RANK INTO AND ALONG D1297 INTO R68 AND PROCEED TO NQUTHU TAXI RANK AND RETURN.  12-12  2207GY2207GY00050409 - HLAZAKAZI TO NQUTHU FROM MABULULWANE SUB TAXI RANK INTO AND ALONG D1362, INTO R68 AND PROCEED TO NQUTHU TAXI RANK AND RETURN.  12-13  2207GY2207GY00050410 - MBOKODWENI TO NQUTU FROM MBOKODWE TO NQUTHU INTO AND ALONG L1992, INTO R68 PROCEED TO NQUTHU TAXI RANK AND RETURN.  12-14  2207GY2207GY00050411 - GRACE SUB TO NOUTU FROM MBOKODWE TO NQUTHU INTO AND ALONG L1992, INTO R68 PROCEED TO NQUTHU TAXI RANK AND RETURN.  12-15  2207GY2207GY0005041 - GRACE SUB TO NOUTU FROM GRACE SUB RANK, INTO AND ALONG P53 TO NQUTHU TAXI RANK AND RETURN.  12-16  2207GY2207GY0005041 - GRACE SUB TO NOUTU FROM GRACE SUB RANK, INTO AND ALONG P54, INTO R34, RIGHT INTO P251 AND PROCEED TO NZIMANDE MINE AND RETURN.  12-17  2207GY2207GY0005041 - GRACE SUB TO NOUTU FROM GRACE SUB RANK, INTO AND ALONG P54, INTO R34, RIGHT INTO P251 AND PROCEED TO NZIMANDE MINE AND RETURN.  12-17  2207GY2207GY0005041 - GRACE SUB TO NDIMANDE FROM GRACE SUB RANK, INTO AND ALONG P54, INTO R34, RIGHT INTO P251 AND PROCEED TO NZIMANDE MINE AND RETURN.  12-18  2207GY2207GY0005041 - GRACE SUB TO NDIMODE FROM GRACE SUB RANK INTO AND ALONG P54, RIGHT INTO AND ALONG P34-2, INTO P33 INTO VICTORIA STREET, RIGHT INTO SMITH STREET, INTO THE DUNDEE TAXI RAN	12.6	FROM AUGUSTINE'S SCHOOL INTO AND ALONG D1361, RIGHT INTO R68 AN	ID PROCI	EED TO NQUTHU TAXI RANK AND RETURN ALONG THE FORWARD		
FROM HLATHI DAM SUB RANK INTO AND ALONG R68 TO NOUTHU TAXI RANK AND RETURN ALONG THE FORWARD ROUTE IN RESERVE.  20707922076Y0207676. ISANDLAWAN TO NOUTHU FROM ISANDLAWAN TO RAND ALONG P58, TURN LEFT INTO R68 AND PROCEED TO NOUTHU TAXI RANK AND RETURN ALONG THE FORWARD ROUTE IN REVERSE.  12.10  20707922076Y00047678. NOEPHENI TO NOUTU FROM NOEPHENI TO NOUTU FROM NOEPHENI SUB TAXI RANK INTO AND ALONG P58, TURN INTO R68 AND PROCEED TO NOUTHU TAXI RANK AND RETURN ALONG THE FORWARD ROUTE IN RESERVE.  20707922076Y00050375. MABULULWANE TO NOUTU FROM MABULULWANE SUB TAXI RANK INTO AND ALONG D1297 INTO R68 AND PROCEED TO NOUTHU TAXI RANK AND RETURN.  12.12  20707922076Y00050375. MABULULWANE TO NOUTU FROM MABULULWANE SUB TAXI RANK INTO AND ALONG D1362, INTO R68 AND PROCEED TO NOUTHU TAXI RANK AND RETURN.  12.13  20707922076Y00050409. HLAZAKAZI TO NOUTHO FROM HLAZAKAZI SUB TAXI RANK INTO AND ALONG D1362, INTO R68 AND PROCEED TO NOUTHU TAXI RANK AND RETURN.  12.14  20707922076Y00050410. MBOKODWENI TO NOUTU FROM MBOKODWENI TO NOUTHU TAXI RANK AND RETURN.  12.15  20707922076Y00050411. GRACE SUB TO NOUTU FROM MBOKODWENI TO NOUTHU TAXI RANK AND RETURN.  12.16  20707922076Y00050411. GRACE SUB TO NOUTHU TAXI RANK AND RETURN.  12.17  20707922076Y00050412. GRACE SUB TO NOUTHU TAXI RANK AND RETURN.  12.18  20707922076Y00050412. GRACE SUB TO NOUTHU TAXI RANK AND RETURN.  12.19  20707922076Y00050413. GRACE SUB TO NOUTHU TAXI RANK AND RETURN.  12.19  20707922076Y00050413. GRACE SUB TO NOUTHU TAXI RANK AND RETURN.  12.19  20707922076Y00050413. GRACE SUB TO NOUTHU TAXI RANK AND RETURN.  12.19  20707922076Y00050413. GRACE SUB TO NOUTHU TAXI RANK AND RETURN.  12.19  20707922076Y00050413. GRACE SUB TO NOUTHU TAXI RANK AND RETURN.  12.19  20707922076Y00050413. GRACE SUB TO NOUTHU TAXI RANK AND RETURN.  12.19  20707922076Y00050413. GRACE SUB TO NOUTHU TAXI RANK AND RETURN.  12.20707922076Y00050413. GRACE SUB TO WINHEID ROUTH AND RETURN.  12.20707922076Y00050413. GRACE SUB TO WINHEID ROUTH AND RETURN.  12.20707922076Y00050414. GRACE SUB TO WIN	12.7		NK AND	RETURN ALONG THE FORWARD ROUTE IN RESERVE		
FROM ISANDLWANA SUB RANK INTO AND ALONG P58,TURN LEFT INTO R68 AND PROCEED TO NQUTHU TAXI RANK AND RETURN ALONG THE FORWARD ROUTE IN REVERSE.  12.10 2207GY2207GY000547873 - NOEPHENI TO NQUTU FROM NOEPHENI SUB TAXI RANK INTO AND ALONG P58,TURN INTO R68 AND PROCEED TO NQUTHU TAXI RANK AND RETURN ALONG THE FORWARD ROUTE IN RESERVE.  12.11 2207GY2207GY00050375 - MABULUWANE TO NQUTU FROM MABULULWANE SUB TAXI RANK INTO AND ALONG D1297 INTO R68 AND PROCEED TO NQUTHU TAXI RANK AND RETURN.  12.12 2207GY2207GY00050499 - HLAZAKAZI TO NQUTHO FROM MABULULWANE SUB TAXI RANK INTO AND ALONG D1362, INTO R68 AND PROCEED TO NQUTHU TAXI RANK AND RETURN.  12.13 2207GY2207GY00050499 - HLAZAKAZI TO NQUTHO FROM MBOKODWEN TO NQUTH HORD ROUTH TAXI RANK AND RETURN.  12.14 2207GY2207GY00050411 - GRACE SUB TO NQUTU FROM MBOKODWEN TO NQUTHU INTO AND ALONG D1362, INTO R68 PROCEED TO NQUTHU TAXI RANK AND RETURN.  12.15 2207GY2207GY00050411 - GRACE SUB TO NQUTU FROM BOKODWEN TO NQUTHU TAXI RANK AND RETURN.  12.16 2207GY2207GY00050413 - GRACE SUB TO NQUTHU TAXI RANK AND RETURN.  12.17 2207GY2207GY00050413 - GRACE SUB TO NQUTHU TAXI RANK AND RETURN.  12.18 2207GY2207GY00050413 - GRACE SUB TO NQUTHU TAXI RANK AND PROCEED TO NZIMANDE MINE AND RETURN.  12.19 2207GY2207GY00050413 - GRACE SUB TO NONDROUTH TAXI RANK AND PROCEED TO NZIMANDE MINE AND RETURN.  12.11 2207GY2207GY00050413 - GRACE SUB TO NONDROUTH TAXI RANK AND PROCEED TO NZIMANDE MINE AND RETURN.  12.11 2207GY2207GY00050413 - GRACE SUB TO NONDROUTH TAXI RANK AND RETURN.  12.12 2207GY2207GY00050413 - GRACE SUB TO NONDROUTH TAXI RANK AND RETURN.  12.13 2207GY2207GY00050413 - GRACE SUB TO NONDROUTH TAXI RANK AND RETURN.  12.14 2207GY2207GY00050413 - GRACE SUB TO DUNDRE FROM GRACE SUB RANK TO NUBDE INTO AND ALONG P54, LEFT INTO AND ALONG P34-2, INTO P33 INTO VICTORIA STREET, RIGHT INTO SMITH STREET, INTO THE DUNDRE TAXI RANK AND RETURN.  12.21 2207GY2207GY00050413 - GRACE SUB TO KINGSLEY FROM GRACE SUB RANK TO KINGSLEY, INTO AND ALONG P54 TO BLOODRIVER, LEFT INTO P34-2, INTO P33, LEFT INTO KIN	12.8		NK AND F	RETURN ALONG THE FORWARD ROUTE IN RESERVE.		
FROM NCEPHENI SUB TAXI RANK INTO AND ALONG P58,TURN INTO R68 AND PROCEED TO NQUTHU TAXI RANK AND RETURN ALONG THE FORWARD ROUTE IN RESERVE.  12.11 2207GY2207GY00050375 - MABULULWANE TO NQUTU FROM MABULULWANE SUB TAXI RANK INTO AND ALONG D1297 INTO R68 AND PROCEED TO NQUTHU TAXI RANK AND RETURN.  12.12 207GY2207GY00050499 - HLAZAKAZI TO NQUTHU FROM MABULULWANE SUB TAXI RANK INTO AND ALONG D1362, INTO R68 AND PROCEED TO NQUTHU TAXI RANK AND RETURN.  12.13 207GY2207GY00050410 - MBOKODWEN TO NQUTHU FROM MBOKODWEN TO NQUTHU TAXI RANK AND RETURN.  12.14 2207GY2207GY00050411 - GRACE SUB TO NQUTHU FROM MBOKODWEN TO NQUTHU TAXI RANK AND RETURN.  12.15 FROM GRACE SUB RANK INTO AND ALONG P53 TO NQUTHU TAXI RANK AND RETURN.  12.16 2207GY2207GY00050412 - GRACE SUB TO NZIMANDE FROM GRACE SUB RANK INTO AND ALONG P54, INTO R34, RIGHT INTO P251 AND PROCEED TO NZIMANDE MINE AND RETURN.  12.16 2207GY2207GY00050413 - GRACE SUB TO NZIMANDE FROM GRACE SUB RANK, INTO AND ALONG P54, INTO R34, RIGHT INTO P251 AND PROCEED TO NZIMANDE MINE AND RETURN.  12.17 2207GY2207GY00050413 - GRACE SUB TO NZIMANDE FROM GRACE SUB RANK TO MONDLO ALONG P54, INTO R34, RIGHT INTO P251 AND PROCEED TO NZIMANDE MINE AND RETURN.  12.18 2207GY2207GY00050413 - GRACE SUB TO NONDLO FA4, RIGHT INTO P251 AND PROCEED TO NZIMANDE MINE AND RETURN.  12.19 2207GY2207GY00050413 - GRACE SUB TO DINDLE FROM GRACE SUB RANK TO MONDLO ALONG P54, INTO R34, RIGHT INTO AND ALONG P34-2, INTO P33 INTO VICTORIA STREET, RIGHT INTO SMITH STREET, INTO THE DUNDEE TAXI RANK AND RETURN.  12.19 2207GY2207GY00050417 - GRACE SUB TO WEYHEID FROM GRACE SUB RANK TO WEYHEID, INTO AND ALONG P54, RIGHT INTO AND ALONG P34-2, INTO P33, LEFT INTO KINGSLEY, INTO AND ALONG P54, RIGHT INTO AND ALONG P54-2, INTO P33, LEFT INTO KINGSLEY, INTO AND ALONG P54, RIGHT INTO AND ALONG P54-2, INTO P33, LEFT INTO KINGSLEY, INTO AND ALONG P54, RIGHT INTO AND PROCEED TO UTRECHT, LEFT INTO UTRECHT TAXI RANK AND RETURN.  12.20 2207GY2207GY00050417 - GRACE SUB TO WINGSLEY FROM GRACE SUB TAXI RANK, INTO AND ALONG P54,	12.9	FROM ISANDLWANA SUB RANK INTO AND ALONG P58, TURN LEFT INTO R6	8 AND PF	ROCEED TO NQUTHU TAXI RANK AND RETURN ALONG THE		
FROM MABULULWANE SUB TAXI RANK INTO AND ALONG D1297 INTO R68 AND PROCEED TO NQUTHU TAXI RANK AND RETURN.  12.12 2207GY2207GY00050419 - HLAZAKAZI TO NQUTHU FROM HLAZAKAZI SUB TAXI RANK INTO AND ALONG D1362, INTO R68 AND PROCEED TO NQUTHU TAXI RANK AND RETURN.  12.13 2207GY2207GY00050410 - MBOKODWENI TO NQUTU FROM MBOKODWE TO NQUTHU INTO AND ALONG L1992, INTO R68 PROCEED TO NQUTHU TAXI RANK AND RETURN.  12.14 2207GY2207GY00050411 - GRACE SUB TO NQUTU FROM MBOKODWE TO NQUTHU INTO AND ALONG P53, INTO R68 PROCEED TO NQUTHU TAXI RANK AND RETURN.  12.15 2207GY2207GY00050411 - GRACE SUB TO NQUTU FROM GRACE SUB RANK, INTO AND ALONG P53, INTO R34, RIGHT INTO P251 AND PROCEED TO NZIMANDE MINE AND RETURN.  12.16 2207GY2207GY00050413 - GRACE SUB TO NZIMANDE FROM GRACE SUB RANK, INTO AND ALONG P54, INTO R34, RIGHT INTO P251 AND PROCEED TO NZIMANDE MINE AND RETURN.  12.17 2207GY2207GY00050414 - GRACE SUB TO NZIMANDE FROM GRACE SUB RANK, INTO AND ALONG P54, INTO R34, RIGHT INTO P251 AND PROCEED TO NZIMANDE MINE AND RETURN.  12.18 2207GY2207GY00050414 - GRACE SUB TO MONDLO FROM GRACE SUB RANK TO MONDLO ALONG P54, LEFT INTO AND ALONG P34-2, INTO P33 INTO VICTORIA STREET, RIGHT INTO SMITH STREET, INTO THE DUNDEE TAXI RANK AND RETURN.  12.18 2207GY2207GY00050415 - GRACE SUB TO DUNDEE FROM GRACE SUB RANK TO DUNDEE, INTO AND ALONG P54, RIGHT INTO AND ALONG P34-2, INTO P33 INTO VICTORIA STREET, RIGHT INTO SMITH STREET, INTO THE DUNDEE TAXI RANK AND RETURN.  12.20 2207GY2207GY00050417 - GRACE SUB TO KINGSLEY FROM GRACE SUB RANK TO VRYHEID, INTO AND ALONG P54, RIGHT INTO AND ALONG P34-2, INTO P33, LEFT INTO KINGSLEY, INTO AN APPROVED TAXI RANK AND RETURN.  12.21 2207GY2207GY00050418 - GRACE SUB TO KINGSLEY FROM GRACE SUB RANK TO VRYHEID, INTO AND ALONG P54 TO BLOODRIVER, LEFT INTO P34-2, INTO P33, LEFT INTO KINGSLEY, INTO AN APPROVED TAXI RANK AND RETURN.  12.22 2207GY2207GY00050418 - GRACE SUB TO LYRECHT FROM GRACE SUB TAXI RANK AND RETURN.  12.22 2207GY2207GY00050418 - GRACE SUB TO LYRECHT FROM GRACE SUB TAXI RANK AND ALONG P54, INTO	12.10	FROM NCEPHENI SUB TAXI RANK INTO AND ALONG P58, TURN INTO R68 AI	ND PROC	EED TO NQUTHU TAXI RANK AND RETURN ALONG THE FORWARD		
FROM HLAZAKAZI SUB TAXI RANK INTO AND ALONG D1362, INTO R68 AND PROCEED TO NQUTHU TAXI RANK AND RETURN.  12.13 2207GY2207GY00050411 - GRACE SUB TO NQUTU FROM MBOKODWE TO NQUTHU INTO AND ALONG L1992, INTO R68 PROCEED TO NQUTHU TAXI RANK AND RETURN.  12.14 2207GY2207GY00050411 - GRACE SUB TO NQUTU FROM GRACE SUB RANK INTO AND ALONG P53 TO NQUTHU TAXI RANK AND RETURN.  12.15 2207GY2207GY00050412 - GRACE SUB TO NZIMANDE FROM GRACE SUB RANK, INTO AND ALONG P54, INTO R34, RIGHT INTO P251 AND PROCEED TO NZIMANDE MINE AND RETURN.  12.16 2207GY2207GY00050413 - GRACE SUB TO NZIMANDE FROM GRACE SUB RANK, INTO AND ALONG P54, INTO R34, RIGHT INTO P251 AND PROCEED TO NZIMANDE MINE AND RETURN.  12.17 2207GY2207GY00050413 - GRACE SUB TO NZIMANDE FROM GRACE SUB RANK TO MONDLO ALONG P54, INTO R34, RIGHT INTO P251 AND PROCEED TO NZIMANDE MINE AND RETURN.  12.18 2207GY2207GY00050413 - GRACE SUB TO MONDLO FROM GRACE SUB RANK TO MONDLO ALONG P54, LEFT INTO AND ALONG P34-2, INTO P33 INTO VICTORIA STREET, RIGHT INTO SMITH STREET, INTO THE DUNDEE TAXI RANK AND RETURN.  12.19 2207GY2207GY00050413 - GRACE SUB TO VRYHEID FROM GRACE SUB RANK TO VRYHEID, INTO AND ALONG P54, RIGHT INTO AND ALONG P34-2, INTO P33 INTO VICTORIA STREET, TO THE VRYHEID TAXI RANK AND RETURN,  12.20 2207GY2207GY00050413 - GRACE SUB TO VRYHEID FROM GRACE SUB RANK TO VRYHEID, INTO AND ALONG P54, RIGHT INTO AND ALONG P34-2, INTO KERK -CHURCH STREET, TO THE VRYHEID TAXI RANK AND RETURN,  12.21 2207GY2207GY00050413 - GRACE SUB TO VINGSLEY FROM GRACE SUB RANK TO KINGSLEY, INTO AND ALONG P54 TO BLOODRIVER, LEFT INTO P34-2, INTO P33, LEFT INTO KINGSLEY, INTO AN APPROVED TAXI RANK AND RETURN.  12.22 2207GY2207JS100050413 - GRACE SUB TO UTRECHT FROM GRACE SUB TAXI RANK, INTO AND ALONG P54, INTO R34 (P41), AND PROCEED TO UTRECHT, LEFT INTO UTRECHT TAXI RANK AND RETURN.  12.21 2207GY2207JS10047669 - NQUTHU TO NONDWENI FROM NQUTHU TO EMONDLO TAXI RANK ALONG P54, IURN OFF AT MASONDO CROSSING WHICH BECOMES R9 PICKING UP AND DROPPING OFF EN FROM NQUTHU TO EMONDLO TAXI RANK ALONG P	12.11		AND PRO	CEED TO NQUTHU TAXI RANK AND RETURN.		
FROM MBOKODWE TO NQUTHU INTO AND ALONG L1992, INTO R68 PROCEED TO NQUTHU TAXI RANK AND RETURN.  12.14 2207GY2207GY00050411 - GRACE SUB TO NQUTU FROM GRACE SUB RANK INTO AND ALONG P53 TO NQUTHU TAXI RANK AND RETURN.  12.15 2207GY2207GY00050412 - GRACE SUB TO NZIMANDE FROM GRACE SUB RANK, INTO AND ALONG P54, INTO R34, RIGHT INTO P251 AND PROCEED TO NZIMANDE MINE AND RETURN.  12.16 2207GY2207GY00050413 - GRACE SUB TO NZIMANDE FROM GRACE SUB RANK, INTO AND ALONG P54, INTO R34, RIGHT INTO P251 AND PROCEED TO NZIMANDE MINE AND RETURN.  12.17 2207GY2207GY00050414 - GRACE SUB TO MONDLO FROM GRACE SUB RANK TO MONDLO ALONG P54, INTO R34, RIGHT INTO P251 AND PROCEED TO NZIMANDE MINE AND RETURN.  12.18 2207GY2207GY00050415 - GRACE SUB TO MONDLE FROM GRACE SUB RANK TO DUNDEE, INTO AND ALONG P54, LEFT INTO AND ALONG P34-2, INTO P33 INTO VICTORIA STREET, RIGHT INTO SMITH STREET, INTO THE DUNDEE TAXI RANK AND RETURN.  12.19 2207GY2207GY00050415 - GRACE SUB TO VRYHEID FROM GRACE SUB RANK TO VRYHEID, INTO AND ALONG P54, RIGHT INTO AND ALONG P34-2, INTO KERK -CHURCH STREET, TO THE VRYHEID TAXI RANK AND RETURN.  12.20 2207GY2207GY00050415 - GRACE SUB TO KINGSLEY FROM GRACE SUB RANK TO VRYHEID, INTO AND ALONG P54, RIGHT INTO AND ALONG P34-2, INTO P33, LEFT INTO KIRGSLEY, INTO AN APPROVED TAXI RANK AND RETURN.  12.21 2207GY2207GY00050417 - GRACE SUB TO KINGSLEY FROM GRACE SUB RANK TO KINGSLEY, INTO AND ALONG P54 TO BLOODRIVER, LEFT INTO P34-2, INTO P33, LEFT INTO KINGSLEY, INTO AN APPROVED TAXI RANK AND RETURN.  12.22 2207GY2207GY00050418 - GRACE SUB TO UTRECHT FROM GRACE SUB TAXI RANK AND RETURN.  12.23 2207GY2207GY00050418 - GRACE SUB TO UTRECHT FROM GRACE SUB TAXI RANK AND RETURN.  12.24 PROM GRACE SUB TAXI RANK TO NONDWENI FROM NOUTHU TAXI RANK TO NONDWENI FROM NOUTHU TAXI RANK TO NONDWENI FROM NOUTHU TO EMONDLO TAXI RANK ALONG P54, INTO G74 (P41), AND PROCEED TO UTRECHT, LEFT INTO UTRECHT TAXI RANK AND RETURN.  12.25 PROM NOUTHU TO EMONDLO TAXI RANK ALONG P54, TURN OFF AT MASONDO CROSSING WHICH BECOMES R9 PICKING UP AND DROPPIN	12.12		PROCEE	D TO NQUTHU TAXI RANK AND RETURN.		
12.15 2207GY2207GY00050412 - GRACE SUB TO NZIMANDE FROM GRACE SUB TO NZIMANDE MERCURN.  12.16 2207GY2207GY00050413 - GRACE SUB TO NZIMANDE FROM GRACE SUB RANK, INTO AND ALONG P54, INTO R34, RIGHT INTO P251 AND PROCEED TO NZIMANDE MINE AND RETURN.  12.17 2207GY2207GY00050413 - GRACE SUB TO NZIMANDE FROM GRACE SUB RANK, INTO AND ALONG P54, INTO R34, RIGHT INTO P251 AND PROCEED TO NZIMANDE MINE AND RETURN.  12.17 2207GY2207GY00050414 - GRACE SUB TO MONDLO FROM GRACE SUB RANK TO MONDLO ALONG P411 AND RETURN.  12.18 2207GY2207GY00050415 - GRACE SUB TO DUNDEE FROM GRACE SUB RANK TO DUNDEE, INTO AND ALONG P54, LEFT INTO AND ALONG P34-2, INTO P33 INTO VICTORIA STREET, RIGHT INTO SMITH STREET, INTO THE DUNDEE TAXI RANK AND RETURN.  12.19 2207GY2207GY00050416 - GRACE SUB TO VRYHEID FROM GRACE SUB RANK TO VRYHEID, INTO AND ALONG P54, RIGHT INTO AND ALONG P34-2, INTO KERK -CHURCH STREET, TO THE VRYHEID TAXI RANK AND RETURN.  12.20 2207GY2207GY00050417 - GRACE SUB TO KINGSLEY FROM GRACE SUB RANK TO KINGSLEY, INTO AND ALONG P54 TO BLOODRIVER, LEFT INTO P34-2, INTO P33, LEFT INTO KINGSLEY, INTO AN APPROVED TAXI RANK AND RETURN.  12.21 2207GY2207GY00050418 - GRACE SUB TO UTRECHT FROM GRACE SUB TAXI RANK AND RETURN.  12.22 2207GY2207GY00050418 - GRACE SUB TO UTRECHT FROM GRACE SUB TAXI RANK AND RETURN.  12.23 PROVED TAXI RANK AND RETURN.  12.24 2207GY2207GY00050418 - GRACE SUB TO UTRECHT FROM GRACE SUB TAXI RANK, INTO AND ALONG P54, INTO R34 (P41), AND PROCEED TO UTRECHT, LEFT INTO UTRECHT TAXI RANK AND RETURN.  12.24 PROM GRACE SUB TAXI RANK, INTO AND ALONG P54, INTO R34 (P41), AND PROCEED TO UTRECHT, LEFT INTO UTRECHT TAXI RANK AND RETURN.  12.25 PROM SQUTHU TAXI RANK AND RETURN OF AN AND RETURN ALONG THE FORWARD ROUTE IN REVERSE.(PICKING UP AND SETTING DOWN PASSENGERS EN ROUTE.  12.26 PROM NQUTHU TO EMONDLO TAXI RANK ALONG P54, TURN OFF AT MASONDO CROSSING WHICH BECOMES R9 PICKING UP AND DROPPING OFF EN	12.13		ED TO N	QUTHU TAXI RANK AND RETURN.		
12.16 2207GY2207GY00050413 - GRACE SUB TO NZIMANDE FROM GRACE SUB TO RZIMANDE AND ALONG P54, INTO R34, RIGHT INTO P251 AND PROCEED TO NZIMANDE MINE AND RETURN.  12.17 2207GY2207GY00050414 - GRACE SUB TO MONDLO FROM GRACE SUB RANK, INTO AND ALONG P54, INTO R34, RIGHT INTO P251 AND PROCEED TO NZIMANDE MINE AND RETURN.  12.18 2207GY2207GY00050415 - GRACE SUB TO MONDLO FROM GRACE SUB RANK TO MONDLO ALONG P411 AND RETURN.  12.19 2207GY2207GY00050415 - GRACE SUB TO DUNDEE FROM GRACE SUB RANK TO DUNDEE, INTO AND ALONG P54, LEFT INTO AND ALONG P34-2, INTO P33 INTO VICTORIA STREET, RIGHT INTO SMITH STREET, INTO THE DUNDEE TAXI RANK AND RETURN.  12.19 2207GY2207GY00050416 - GRACE SUB TO VRYHEID FROM GRACE SUB RANK TO VRYHEID, INTO AND ALONG P54, RIGHT INTO AND ALONG P34-2, INTO KERK -CHURCH STREET, TO THE VRYHEID TAXI RANK AND RETURN.  12.20 2207GY2207GY00050417 - GRACE SUB TO KINGSLEY FROM GRACE SUB RANK TO KINGSLEY, INTO AND ALONG P54 TO BLOODRIVER, LEFT INTO P34-2, INTO P33, LEFT INTO KINGSLEY, INTO AN APPROVED TAXI RANK AND RETURN.  12.21 2207GY2207GY00050418 - GRACE SUB TO WIRECHT FROM GRACE SUB TAXI RANK, INTO AND ALONG P54, INTO R34 (P41), AND PROCEED TO UTRECHT, LEFT INTO UTRECHT TAXI RANK AND RETURN.  12.22 2207GY2207J510047659 - NQUTU TO NONDWENI FROM NQUTHU TAXI RANK INTO AND ALONG MAIN ROAD (P36-2 AND RETURN ALONG THE FORWARD ROUTE IN REVERSE.(PICKING UP AND SETTING DOWN PASSENGERS EN ROUTE.  12.23 2207GY2207J510047669 - NQUTHU TO EMONDLO FFROM NQUTHU TO EMONDLO TAXI RANK ALONG P54, TURN OFF AT MASONDO CROSSING WHICH BECOMES R9 PICKING UP AND DROPPING OFF EN FROM NQUTHU TO EMONDLO TAXI RANK ALONG P54, TURN OFF AT MASONDO CROSSING WHICH BECOMES R9 PICKING UP AND DROPPING OFF EN FROM NQUTHU TO EMONDLO TAXI RANK ALONG P54, TURN OFF AT MASONDO CROSSING WHICH BECOMES R9 PICKING UP AND DROPPING OFF EN	12.14		ND RETU	RN.		
12.17 PROM GRACE SUB RANK, INTO AND ALONG P54, INTO R34, RIGHT INTO P251 AND PROCEED TO NZIMANDE MINE AND RETURN.  12.18 PROM GRACE SUB RANK TO MONDLO ALONG P411 AND RETURN.  12.19 PROM GRACE SUB RANK TO DUNDEE, INTO AND ALONG P54, LEFT INTO AND ALONG P34-2, INTO P33 INTO VICTORIA STREET, RIGHT INTO SMITH STREET, INTO THE DUNDEE TAXI RANK AND RETURN.  12.19 PROM GRACE SUB RANK TO PROVIDED FROM GRACE SUB TO VRYHEID FROM GRACE SUB RANK TO VRYHEID, INTO AND ALONG P54, RIGHT INTO AND ALONG P34-2, INTO KERK -CHURCH STREET, TO THE VRYHEID TAXI RANK AND RETURN.  12.20 PROVIDED FROM GRACE SUB RANK TO KINGSLEY, INTO AND ALONG P54 TO BLOODRIVER, LEFT INTO P34-2, INTO P33, LEFT INTO KINGSLEY, INTO AN APPROVED TAXI RANK AND RETURN.  12.21 PROM GRACE SUB RANK TO KINGSLEY, INTO AND ALONG P54 TO BLOODRIVER, LEFT INTO P34-2, INTO P33, LEFT INTO KINGSLEY, INTO AN APPROVED TAXI RANK AND RETURN.  12.21 PROM GRACE SUB TAXI RANK, INTO AND ALONG P54, INTO R34 (P41), AND PROCEED TO UTRECHT, LEFT INTO UTRECHT TAXI RANK AND RETURN.  12.22 PROM GRACE SUB TAXI RANK, INTO AND ALONG P54, INTO R34 (P41), AND PROCEED TO UTRECHT, LEFT INTO UTRECHT TAXI RANK AND RETURN.  12.22 PROM GRACE SUB TAXI RANK, INTO AND ALONG P54, INTO R34 (P41), AND PROCEED TO UTRECHT, LEFT INTO UTRECHT TAXI RANK AND RETURN.  12.23 PROM SETTING DOWN PASSENGERS EN ROUTE.  12.24 PROM NOUTHU TAXI RANK TO NONDWENI TAXI RANK ALONG MAIN ROAD (P36-2 AND RETURN ALONG THE FORWARD ROUTE IN REVERSE.(PICKING UP AND SETTING DOWN PASSENGERS EN ROUTE.  12.23 PROM NOUTHU TO EMONDLO TAXI RANK ALONG P54, TURN OFF AT MASONDO CROSSING WHICH BECOMES R9 PICKING UP AND DROPPING OFF EN FROM NOUTHU TO EMONDLO TAXI RANK ALONG P54, TURN OFF AT MASONDO CROSSING WHICH BECOMES R9 PICKING UP AND DROPPING OFF EN		FROM GRACE SUB RANK, INTO AND ALONG P54, INTO R34, RIGHT INTO P2	251 AND F	PROCEED TO NZIMANDE MINE AND RETURN.		
12.18 2207GY2207GY00050415 - GRACE SUB TO DUNDEE FROM GRACE SUB RANK TO DUNDEE, INTO AND ALONG P54, LEFT INTO AND ALONG P34-2, INTO P33 INTO VICTORIA STREET, RIGHT INTO SMITH STREET, INTO THE DUNDEE TAXI RANK AND RETURN.  12.19 2207GY2207GY00050416 - GRACE SUB TO VRYHEID FROM GRACE SUB RANK TO VRYHEID, INTO AND ALONG P54, RIGHT INTO AND ALONG P34-2, INTO KERK -CHURCH STREET, TO THE VRYHEID TAXI RANK AND RETURN,  12.20 2207GY2207GY00050417 - GRACE SUB TO KINGSLEY FROM GRACE SUB RANK TO KINGSLEY, INTO AND ALONG P54 TO BLOODRIVER, LEFT INTO P34-2, INTO P33, LEFT INTO KINGSLEY, INTO AN APPROVED TAXI RANK AND RETURN.  12.21 2207GY2207GY00050418 - GRACE SUB TO UTRECHT FROM GRACE SUB TAXI RANK AND RETURN.  12.22 2207GY2207GY00050418 - GRACE SUB TO UTRECHT FROM GRACE SUB TAXI RANK, INTO AND ALONG P54, INTO R34 (P41), AND PROCEED TO UTRECHT, LEFT INTO UTRECHT TAXI RANK AND RETURN.  12.22 2207GY2207J510047659 - NQUTU TO NONDWENI FROM NQUTHU TAXI RANK TO NONDWENI TAXI RANK ALONG MAIN ROAD (P36-2 AND RETURN ALONG THE FORWARD ROUTE IN REVERSE.(PICKING UP AND SETTING DOWN PASSENGERS EN ROUTE.)  12.23 2207GY2207J510047669 - NQUTHU TO EMONDLO FROM NQUTHU TO EMONDLO TAXI RANK ALONG P54, TURN OFF AT MASONDO CROSSING WHICH BECOMES R9 PICKING UP AND DROPPING OFF EN	12.16		251 AND F	PROCEED TO NZIMANDE MINE AND RETURN.		
FROM GRACE SUB RANK TO DUNDEE, INTO AND ALONG P54, LEFT INTO AND ALONG P34-2, INTO P33 INTO VICTORIA STREET, RIGHT INTO SMITH STREET, INTO THE DUNDEE TAXI RANK AND RETURN.  12.19  2207GY2207GY00050416 - GRACE SUB TO VRYHEID FROM GRACE SUB RANK TO VRYHEID, INTO AND ALONG P54, RIGHT INTO AND ALONG P34-2, INTO KERK -CHURCH STREET, TO THE VRYHEID TAXI RANK AND RETURN,  12.20  2207GY2207GY00050417 - GRACE SUB TO KINGSLEY FROM GRACE SUB RANK TO KINGSLEY, INTO AND ALONG P54 TO BLOODRIVER, LEFT INTO P34-2, INTO P33, LEFT INTO KINGSLEY, INTO AN APPROVED TAXI RANK AND RETURN.  12.21  2207GY2207GY00050418 - GRACE SUB TO UTRECHT FROM GRACE SUB TAXI RANK, INTO AND ALONG P54, INTO R34 (P41), AND PROCEED TO UTRECHT, LEFT INTO UTRECHT TAXI RANK AND RETURN.  12.22  2207GY2207J510047659 - NQUTU TO NONDWENI FROM NQUTHU TAXI RANK TO NONDWENI TAXI RANK ALONG MAIN ROAD (P36-2 AND RETURN ALONG THE FORWARD ROUTE IN REVERSE. (PICKING UP AND SETTING DOWN PASSENGERS EN ROUTE.  12.23  2207GY2207J510047669 - NQUTHU TO EMONDLO FROM NQUTHU TO EMONDLO TAXI RANK ALONG P54, TURN OFF AT MASONDO CROSSING WHICH BECOMES R9 PICKING UP AND DROPPING OFF EN FROM NQUTHU TO EMONDLO TAXI RANK ALONG P54, TURN OFF AT MASONDO CROSSING WHICH BECOMES R9 PICKING UP AND DROPPING OFF EN	12.17					
FROM GRACE SUB RANK TO VRYHEID, INTO AND ALONG P54, RIGHT INTO AND ALONG P34-2, INTO KERK -CHURCH STREET, TO THE VRYHEID TAXI RANK AND RETURN,  12.20 2207GY2207GY00050417 - GRACE SUB TO KINGSLEY FROM GRACE SUB RANK TO KINGSLEY, INTO AND ALONG P54 TO BLOODRIVER, LEFT INTO P34-2, INTO P33, LEFT INTO KINGSLEY, INTO AN APPROVED TAXI RANK AND RETURN.  12.21 2207GY2207GY00050418 - GRACE SUB TO UTRECHT FROM GRACE SUB TAXI RANK, INTO AND ALONG P54, INTO R34 (P41), AND PROCEED TO UTRECHT, LEFT INTO UTRECHT TAXI RANK AND RETURN.  12.22 2207GY2207J510047659 - NQUTU TO NONDWENI FROM NQUTHU TAXI RANK TO NONDWENI TAXI RANK ALONG MAIN ROAD (P36-2 AND RETURN ALONG THE FORWARD ROUTE IN REVERSE.(PICKING UP AND SETTING DOWN PASSENGERS EN ROUTE.  12.23 2207GY2207J510047669 - NQUTHU TO EMONDLO FROM NQUTHU TO EMONDLO TAXI RANK ALONG P54, TURN OFF AT MASONDO CROSSING WHICH BECOMES R9 PICKING UP AND DROPPING OFF EN FROM NQUTHU TO EMONDLO TAXI RANK ALONG P54, TURN OFF AT MASONDO CROSSING WHICH BECOMES R9 PICKING UP AND DROPPING OFF EN	12.18	FROM GRACE SUB RANK TO DUNDEE, INTO AND ALONG P54, LEFT INTO A	ND ALON	G P34-2, INTO P33 INTO VICTORIA STREET, RIGHT INTO SMITH		
FROM GRACE SUB RANK TO KINGSLEY, INTO AND ALONG P54 TO BLOODRIVER, LEFT INTO P34-2, INTO P33, LEFT INTO KINGSLEY, INTO AN APPROVED TAXI RANK AND RETURN.  12.21 2207GY2207GY00050418 - GRACE SUB TO UTRECHT FROM GRACE SUB TAXI RANK, INTO AND ALONG P54, INTO R34 (P41), AND PROCEED TO UTRECHT, LEFT INTO UTRECHT TAXI RANK AND RETURN.  12.22 2207GY2207J510047659 - NQUTU TO NONDWENI FROM NQUTHU TAXI RANK TO NONDWENI TAXI RANK ALONG MAIN ROAD (P36-2 AND RETURN ALONG THE FORWARD ROUTE IN REVERSE.(PICKING UP AND SETTING DOWN PASSENGERS EN ROUTE.  12.23 2207GY2207J510047669 - NQUTHU TO EMONDLO FROM NQUTHU TO EMONDLO TAXI RANK ALONG P54,TURN OFF AT MASONDO CROSSING WHICH BECOMES R9 PICKING UP AND DROPPING OFF EN	12.19	2207GY2207GY00050416 - GRACE SUB TO VRYHEID FROM GRACE SUB RANK TO VRYHEID, INTO AND ALONG P54, RIGHT INTO AND ALONG P34-2, INTO KERK -CHURCH STREET, TO THE VRYHEID TAXI				
FROM GRACE SUB TAXI RANK, INTO AND ALONG P54, INTO R34 (P41), AND PROCEED TO UTRECHT, LEFT INTO UTRECHT TAXI RANK AND RETURN.  12.22 2207GY2207J510047659 - NQUTU TO NONDWENI FROM NQUTHU TAXI RANK TO NONDWENI TAXI RANK ALONG MAIN ROAD (P36-2 AND RETURN ALONG THE FORWARD ROUTE IN REVERSE.(PICKING UP AND SETTING DOWN PASSENGERS EN ROUTE.  12.23 2207GY2207J510047669 - NQUTHU TO EMONDLO FROM NQUTHU TO EMONDLO TAXI RANK ALONG P54,TURN OFF AT MASONDO CROSSING WHICH BECOMES R9 PICKING UP AND DROPPING OFF EN	12.20	FROM GRACE SUB RANK TO KINGSLEY, INTO AND ALONG P54 TO BLOODF	RIVER, LE	FT INTO P34-2, INTO P33, LEFT INTO KINGSLEY, INTO AN		
FROM NQUTHU TAXI RANK TO NONDWENI TAXI RANK ALONG MAIN ROAD (P36-2 AND RETURN ALONG THE FORWARD ROUTE IN REVERSE.(PICKING UP AND SETTING DOWN PASSENGERS EN ROUTE.  12.23 2207GY2207J510047669 - NQUTHU TO EMONDLO FROM NQUTHU TO EMONDLO TAXI RANK ALONG P54,TURN OFF AT MASONDO CROSSING WHICH BECOMES R9 PICKING UP AND DROPPING OFF EN	12.21		PROCE	ED TO UTRECHT, LEFT INTO UTRECHT TAXI RANK AND RETURN.		
FROM NQUTHU TO EMONDLO TAXI RANK ALONG P54,TURN OFF AT MASONDO CROSSING WHICH BECOMES R9 PICKING UP AND DROPPING OFF EN	12.22	2207GY2207J510047659 - NQUTU TO NONDWENI FROM NQUTHU TAXI RANK TO NONDWENI TAXI RANK ALONG MAIN ROAD (P36-2 AND RETURN ALONG THE FORWARD ROUTE IN REVERSE.(PICKING				
	12.23	FROM NQUTHU TO EMONDLO TAXI RANK ALONG P54, TURN OFF AT MASO	NDO CRO	DSSING WHICH BECOMES R9 PICKING UP AND DROPPING OFF EN		



LGKZNG43-2023-JAN

**REGION: ALL** 

12.24

2207J52207J500047660 - NONDWENI TO VRYHEID
FROM NONDWENI INTO ALONG P63-2,LEFT INTO R48(P59-4) AND PROCEED TO MONDLO - VRYHEID ROAD CROSSING WHICH IS R17, TURN LEFT INTO
R34 AND PROCEED INTO AND ALONG EAST STREET,LEFT INTO CHURCH STREET AND TURN LEFT INTO VRYHEID TAXI RANK AND RETURN ALONG
FORWARD ROUTE IN RESERVE.



LGKZNG43-2023-JAN

-		Transport  Province of KwaZulu-Natal		REGION: ALL
1)	Application Num	nber: APP0149339	2)	Gazette Number: LGKZNG43-2023-JAN
3)	Applicant: XS KH ID NO. 82112260 Association: NQ		4)	Applicant Address: P.O BOX 436 NQUTHU
5)	Existing Licence ID NO. NOT APP	e Holder: NOT APPLICABLE PLICABLE	6)	3135 Existing Licence Holder Address: NOT APPLICABLE
7) 9)	Type of applicati	ion: NEW OPERATING LICENCE INIBUS	8) 10)	Operating Licence Number: NOTAVAILABLE 1 X 15 (SEATED) + 0 (STANDING)
11)	Region: UMZINY	′ATHI		
12.1		0047658 - NQUTHU TO DUNDEE		
		TAXI RANK, INTO P36/2 INTO R68, LEFT INTO R33 I UTHU ALONG THE FORWARD ROUTE IN REVERSE		REET, RIGHT INTO SMITH STREET INTO DUNDEE TAXI RANK AND
12.2	FROM NQUTHU	10047664 - NQUTU TO QHUDENI TAXI RANK INTO AND ALONG R68 AND AND TURN WARD ROUTE IN REVERSE.	I RIGHT INTO P16/3	B TO P32 KWABALOYI QHUDENI AND RETURN TO NQUTHU WITH
12.3		10047665 - SIBONGILE TO NQUTU LE ALONG L1993 INTO R68 AND PROCEED INTO NO	QUTHU TAXI RANK	AND RETURN.
12.4		0047666 - MABULULWANE TO NQUTU .WANE SUB TAXI RANK INTO AND ALONG D1297 IN	ITO R68 AND PROC	CEED TO NQUTHU TAXI RANK AND RETURN.
12.5			GHT INTO P54 AND	PROCEED TO NOUTHU TAXI RANK AND RETURN ALONG THE
12.6			O R68 AND PROCE	ED TO NQUTHU TAXI RANK AND RETURN ALONG THE FORWARD
12.7		0047674 - SILUTSHANA TO NQUTU ANA SUB RANK INTO AND ALONG R68 TO NQUTHU	I TAXI RANK AND R	EETURN ALONG THE FORWARD ROUTE IN RESERVE
12.8		0047675 - HLATHI DAM TO NQUTU AM SUB RANK INTO AND ALONG R68 TO NOUTHU	TAXI BANK AND B	ETURN ALONG THE FORWARD ROUTE IN RESERVE.
12.9	2207GY2207GY00	0047676 - ISANDLWANA TO NQUTHU ANA SUB RANK INTO AND ALONG P58,TURN LEFT		OCEED TO NOUTHU TAXI RANK AND RETURN ALONG THE
12.10			O R68 AND PROCE	EED TO NQUTHU TAXI RANK AND RETURN ALONG THE FORWAR
12.11		0050375 - MABULULWANE TO NQUTU .WANE SUB TAXI RANK INTO AND ALONG D1297 IN	ITO R68 AND PROC	CEED TO NOUTHU TAXI RANK AND RETURN.
12.12		0050409 - HLAZAKAZI TO NQUTHO ZI SUB TAXI RANK INTO AND ALONG D1362, INTO I	R68 AND PROCEED	D TO NOUTHU TAXI BANK AND BETURN.
12.13	2207GY2207GY00	0050410 - MBOKODWENI TO NQUTU WE TO NQUTHU INTO AND ALONG L1992, INTO R6		
12.14		0050411 - GRACE SUB TO NQUTU UB RANK INTO AND ALONG P53 TO NQUTHU TAXI	RANK AND RETUR	RN.
12.15		0050412 - GRACE SUB TO NZIMANDE UB RANK, INTO AND ALONG P54, INTO R34, RIGHT	INTO P251 AND P	ROCEED TO NZIMANDE MINE AND RETURN.
12.16	2207GY2207GY00	0050413 - GRACE SUB TO NZIMANDE UB RANK, INTO AND ALONG P54, INTO R34, RIGHT		
12.17	2207GY2207GY00	0050414 - GRACE SUB TO MONDLO UB RANK TO MONDLO ALONG P411 AND RETURN.		100225 TO NEIMANDE MINE AND HELDHIN.
12.18	FROM GRACE SU	10050415 - GRACE SUB TO DUNDEE UB RANK TO DUNDEE, INTO AND ALONG P54, LEF HE DUNDEE TAXI RANK AND RETURN.	T INTO AND ALONG	G P34-2, INTO P33 INTO VICTORIA STREET, RIGHT INTO SMITH
12.19			HT INTO AND ALO	NG P34-2, INTO KERK –CHURCH STREET, TO THE VRYHEID TAXI
12.20	FROM GRACE SU	2207GY2207GY20050417 - GRACE SUB TO KINGSLEY FROM GRACE SUB RANK TO KINGSLEY, INTO AND ALONG P54 TO BLOODRIVER, LEFT INTO P34-2, INTO P33, LEFT INTO KINGSLEY, INTO AN APPROVED TAXI RANK AND RETURN.		
12.21		0050418 - GRACE SUB TO UTRECHT UB TAXI RANK, INTO AND ALONG P54, INTO R34 (F	P41), AND PROCEE	D TO UTRECHT, LEFT INTO UTRECHT TAXI RANK AND RETURN.
12.22	2207GY2207J510 FROM NQUTHU 1	0047659 - NQUTU TO NONDWENI		D RETURN ALONG THE FORWARD ROUTE IN REVERSE.(PICKING
12.23	2207GY2207J510 FROM NQUTHU 1	0047669 - NQUTHU TO EMONDLO		SSING WHICH BECOMES R9 PICKING UP AND DROPPING OFF EN
12.24	FROM NONDWE	EED INTO AND ALONG EAST STREET,LEFT INTO CI		DLO - VRYHEID ROAD CROSSING WHICH IS R17, TURN LEFT INT ND TURN LEFT INTO VRYHEID TAXI RANK AND RETURN ALONG



LGKZNG43-2023-JAN

**REGION: ALL** 

Application Number: APP0149358 1)

3) Applicant: MM MLAMBO

ID NO. 6906135521088

Association: ZAMUKUKHANYA TAXI OWNERS ASSOCIATION

Existing Licence Holder: NOT APPLICABLE 5)

**ID NO.** NOT APPLICABLE

Gazette Number: LGKZNG43-2023-JAN 2)

4) Applicant Address: O BOX 1129 PORT SHEPSTONE

**Existing Licence Holder Address:** NOT APPLICABLE 6)

Type of application: NEW OPERATING LICENCE 7)

Vehicle Type: MINIBUS 9) Region: UGU-OGWINI

11)

8) **Operating Licence Number: NOTAVAILABLE** 

1 X 15 (SEATED) + 0 (STANDING) 10)

12.1 22067A22067A00051981 - PORT SHEPSTONE TO MBOTSHE

> FROM PORT SHEPSTONE APPROVED TAXI RANK INTO RYDER STREET TURN RIGHT INTO PORT SHEPSTONE OLD MAIN ROAD CR 107 AND PROCEED TO MBOTSHE AREA. OFF LOAD AND RETURN ALONG FORWARD ROUTE IN REVERSE.

12.2 22067A22067A00051983 - PORT SHEPSTONE TO MGANKA

FROM PORT SHEPSTONE APPROVED TAXI RANK INTO RYDER STREET TURN RIGHT INTO PORT SHEPSTONE OLD MAIN ROAD CR 107 PROCEED ALONG R107 AND PASS BHOBHOYI TURN LEFT INTO D1014 AND PROCEED TO MGANKA. OFF LOAD, LOAD AND RETURN ALONG FORWARD ROUTE IN REVERSE.

12.3 KZPRERC2717062 - MURCHISON (REHOBOTH) TO PORT SHEPSTONE

> FROM MURCHISON TAXI RANK TURN RIGHT INTO MAIN HARDING ROAD AND TURN RIGHT INTO D412 ESPERANZER DRIVE PICK AND DROP TO REHOBOTH AND RETURN BACK INTO MAIN HARDING ROAD PROCEED TO MARBURG AND TURN LEFT INTO NELSON MANDELA DRIVE PICK AND DROP ALONG THE WAY TURN RIGHT INTO RYDER STREET ANOTHER RIGHT INTO DENNIS SHEPSTONE ROAD AND LEFT INTO CORNER STREET PROCEED AND TURN PROCEED TO PASS MARBURG AND TURN LEFT INTO NELSON MANDELA DRIVE PICK AND DROP ALONG THE WAY TURN RIGHT INTO RYDER STREET ANOTHER RIGHT INTO DENNIS SHEPSTONE ROAD AND LEFT INTO CORNER STREET PROCEED AND TURN RIGHT INTO BAZLEY CROSS R102 AND TURN LEFT INTO SINCLAIR ROAD PICK AND DROP INTO ORIBI PLAZA THEN PROCEED INTO AIKEN STREET TURN LEFT ON NELSON MANDELA DRIVE THEN RIGHT INTO RYDER STREET PROCEED INTO PORT SHEPSTONE TAXI RANK AND RETURN BACK USING THE SAME ROUTES AS

12.4 KZPREBC2717111 - MURCHISON (OBIBLELATS) TO PORT SHEPSTONE

FROM MURCHISON TAXI RANK TURN LEFT INTO MAIN HARDING ROAD AND TURN LEFT INTO P262 ORIBI FLATS PICK AND DROP PROCEED TO IDWALA MILLS AND RETURN AND TURN LEFT INTO MAIN HARDING ROAD PROCEED TO MARBURG TURN LEFT TO NELSON MANDELA DRIVE.

12.5 KZPRERC2717160 - MURCHISON (MADAKANE) TO PORT SHEPSTONE

> FROM MURCHISON TAXI RANK TURN RIGHT INTO MAIN HARDING ROAD THEN LEFT INTO D1098 INTO MADAKANE AREA PICK AND DROP ALONG THE IFHOM MURICULOUN LAXI HAMK LUHIN HIGHT INTO MAIN HAHDING HOAD THEN LEFT INTO D1098 INTO MADAKANE AREA PICK AND DROP ALONG THE WAY AND RETURN BACK INTO HARDING MAIN ROAD TURN RIGHT PROCED INTO MARBURG PICK AND DROP, TURN LEFT INTO NELSON MANDELA DRIVE PICK AND DROP ALONG THE WAY TURN RIGHT INTO RYDER STREET ANOTHER RIGHT INTO DENNIS SHEPSTONE ROAD LEFT INTO CORNER STREET PROCEED AND TURN RIGHT INTO BAZLEY CROSS R102 AND TURN LEFT INTO SINCLAIR ROAD PICK AND DROP INTO ORIBI PLAZA THEN PROCEED INTO AIKEN STREET TURN LEFT ON NELSON MANDELA DRIVE THEN RIGHT IN RYDER STREET PROCEED INTO PORT SHEPSTONE TAXI RANK AND RETURN BACK USING THE SAME ROUTES AS DESCRIBED.

12.6 KZPRERC2717209 - MURCHISON (JESUS) TO PORT SHEPSTONE

> FROM MURCHISON TAXI RANK TURN LEFT INTO MAIN HARDING ROAD AND TURN LEFT INTO KWANGWARE PROCEEDING INTO JESUS LOCATION PICK FROM MURCHISON 1AXI HARK TORN LEFT INTO MAIN HARDING HOAD AND TORN LEFT INTO KWANGWABE PROCEEDING INTO JESUS LOCATION PIOL AND DROP INTO SASTI ROAD AND TURN LEFT INTO MAILSON MANDELA DRIVE PICK AND DROP ALONG THE WAY TURN RIGHT INTO RYDER STREET ANOTHER RIGHT INTO DENNIS SHEPSTONE ROAD AND LEFT INTO CORNER STREET PROCEED AND TURN RIGHT INTO BAZLEY CROSS R102 AND TURN LEFT INTO SINCLAIR ROAD PICK AND DROP INTO ORIBI PLAZA THEN PROCEED INTO AIKEN STREET TURN LEFT ON NELSON MANDELA DRIVE THEN RIGHT INTO RYDER STREET PROCEED INTO PORT SHEPSTONE TAXI RANK AND RETURN BACK USING THE SAME ROUTES AS DESCRIBED.

12.7 KZPRERC2717258 - MURCHISON TO (MBOTSHA) TO PORT SHEPSTONE (ALTERNATIVE)

FROM MURCHISON TAXI RANK TURN LEFT INTO MAIN HARDING ROAD AND TURN RIGHT INTO D1014 PICK AND DROP PROCEED INTO MBOTSHA PASSING MGANKA AND TURN BACK INTO MAIN HARDING ROAD PROCEED INTO MARBURG TURN LEFT INTO NELSON MANDELA DRIVE AND PICK AND DROP ALONG THE WAY TURN RIGHT INTO RYDER STREET ANOTHER RIGHT INTO DENNIS SHEPSTONE ROAD AND LEFT INTO CORNER STREET PROCEED AND TURN RIGHT INTO BAZLEY CROSS R102 AND TURN LEFT INTO SINCLAIR ROAD PICK AND DROP INTO ORIBI PLAZA THEN PROCEED INTO AIKEN STREET TURN LEFT ON NELSON MANDELA DRIVE THEN RIGHT INTO RYDER STREET PROCEED INTO PORT SHEPSTONE TAXI RANK AND RETURN BACK USING THE SAME ROUTES AS DESCRIBED.

12.8 KZPRERC2717307 - MURCHISON TO IZINGOLWENI

MURCHISON TAXI RANK TURN RIGHT INTO MAIN HARDING ROAD AND PROCEED ALONG MAIN HARDING ROAD DROP ALONG THE WAY TURN LEFT INTO IZINGOLWENI AND RIGHT P284 IZINGOLWENI TAXI RANK. RETURN BACK WITH NO PASSENGER USING THE SAME ROUTES AS DESCRIBED.

KZPRERC2717356 - MURCHISON TO PORT SHEPSTONE 12.9

> FROM MURCHISON TAXI RANK TURN LEFT INTO MAIN HARDING ROAD PICK AND DROP MAVESHE. CROSS ROADS, NKONKA, KWASTHOLE, KING FHOM MURCHISON TAXI HANK TURN LEFT INTO MAIN HARDING HOAD PICK AND DROP MAYESHE, CHOSS HOADS, NKONKA, KWASTHOLE, KING, MASHEMBENI, GANYAZA, NDUNENI, NOBAMBA, JOJI, ABC, NGWABE, NYENYEZI, MERLEWOOD, MARBURG PROCEED ALONG TURN LEFT INTO NELSON MANDELA DRIVE PICK AND DROP ALONG THE WAY TURN RIGHT INTO RYDER STREET ANOTHER RIGHT INTO DENNIS SHEPSTONE ROAD AND LEFT INTO CORNER STREET PROCEED AND TURN RIGHT INTO BAZLEY CROSS R102 AND TURN LEFT INTO SINCLAIR ROAD PICK AND DROP INTO ORIBI PLAZA THEN PROCEED INTO AIKEN STREET TURN LEFT ON NELSON MANDELA DRIVE THEN RIGHT INTO RYDER STREET PORT SHEPSTONE TAXI RANK AND RETURN BACK USING THE SAME ROUTES AS DESCRIBED WITH PASSENGERS

KZPRERC2717405 - MURCHISON (ILLOVO MILLS) TO PORT SHEPSTONE

FROM MURCHISON TAXI RANK LEFT INTO MAIN HARDING ROAD PROCEED INTO MARBURG PICK AND DROP TURN LEFT INTO LEFT INTO P464
PROCEED INTO ILLOVO MILLS AND TURN LEFT INTO PELICAN ROAD AND TURN RIGHT INTO ALBERSVILLE ROAD AND LEFT INTO MEMORIAL ROAD
PROCEED INTO REYNOLDS STREET AND TURN RIGHT INTO NELSON MANDELA DRIVE PICK AND DROP ALONG THE WAY TURN RIGHT INTO RYDER
STREET ANOTHER RIGHT INTO DENNIS SHEPSTONE ROAD AND LEFT INTO CORNER STREET PROCEED AND TURN RIGHT INTO BAZLEY CROSS R102
AND TURN LEFT INTO SINCLAIR ROAD PICK AND DROP INTO ORIBI PLAZA THEN PROCEED INTO AIKEN STREET TURN LEFT INTO -NELSON MANDELA
DRIVE THEN RIGHT INTO RYDER STREET PROCEED INTO PORT SHEPSTONE TAXI RANK AND RETURN BACK USING THE SAME ROUTES AS DESCRIBED.



LGKZNG43-2023-JAN

**REGION: ALL** 

12.11 KZPRERC2717454 - MURCHISON (MKHOLOMBE) TO PORT SHEPSTONE

FROM MURCHISON TAXI RANK TURN LEFT INTO MAIN HARDING ROAD AND TURN LEFT INTO MKHOLOMBE RETURN BACK INTO CROSS MAIN HARDING ROAD INTO PALM ROAD (MERLEWOOD) AND TURN RIGHT (UNKNOWN ROAD) BACK INTO MAIN HARDING ROAD PROCEED TO PASS MARBURG AND TURN LEFT INTO NELSON MANDELA DRIVE PICK AND DROP ALONG THE WAY TURN RIGHT INTO RYDER STREET ANOTHER RIGHT INTO DENNIS SHEPSTONE ROAD AND LEFT INTO CORNER STREET PROCEED AND TURN RIGHT INTO BAZLEY CROSS R102 AND TURN LEFT INTO SINCLAIR ROAD PICK AND DROP INTO ORIBI PLAZA THEN PROCEED INTO AIKEN STREET TURN LEFT ON NELSON MANDELA DRIVE THEN RIGHT INTO RYDER STREET PROCEED INTO PORT SHEPSTONE TAXI RANK AND RETURN BACK USING THE SAME ROUTES AS DESCRIBED.



LGKZNG43-2023-JAN

**REGION: ALL** 

Application Number: APP0149360 1)

3) Applicant: MM MLAMBO

ID NO. 6906135521088

Association: ZAMUKUKHANYA TAXI OWNERS ASSOCIATION

Existing Licence Holder: NOT APPLICABLE 5)

**ID NO.** NOT APPLICABLE

Gazette Number: LGKZNG43-2023-JAN 2)

4) Applicant Address: O BOX 1129 PORT SHEPSTONE

**Existing Licence Holder Address:** NOT APPLICABLE 6)

Type of application: NEW OPERATING LICENCE 7)

Vehicle Type: MINIBUS 9) Region: UGU-OGWINI

11)

8) **Operating Licence Number: NOTAVAILABLE** 

1 X 15 (SEATED) + 0 (STANDING) 10)

12.1 22067A22067A00051981 - PORT SHEPSTONE TO MBOTSHE

> FROM PORT SHEPSTONE APPROVED TAXI RANK INTO RYDER STREET TURN RIGHT INTO PORT SHEPSTONE OLD MAIN ROAD CR 107 AND PROCEED TO MBOTSHE AREA. OFF LOAD AND RETURN ALONG FORWARD ROUTE IN REVERSE.

12.2 22067A22067A00051983 - PORT SHEPSTONE TO MGANKA

FROM PORT SHEPSTONE APPROVED TAXI RANK INTO RYDER STREET TURN RIGHT INTO PORT SHEPSTONE OLD MAIN ROAD CR 107 PROCEED ALONG R107 AND PASS BHOBHOYI TURN LEFT INTO D1014 AND PROCEED TO MGANKA. OFF LOAD, LOAD AND RETURN ALONG FORWARD ROUTE IN REVERSE.

12.3 KZPRERC2717062 - MURCHISON (REHOBOTH) TO PORT SHEPSTONE

> FROM MURCHISON TAXI RANK TURN RIGHT INTO MAIN HARDING ROAD AND TURN RIGHT INTO D412 ESPERANZER DRIVE PICK AND DROP TO REHOBOTH AND RETURN BACK INTO MAIN HARDING ROAD PROCEED TO MARBURG AND TURN LEFT INTO NELSON MANDELA DRIVE PICK AND DROP ALONG THE WAY TURN RIGHT INTO RYDER STREET ANOTHER RIGHT INTO DENNIS SHEPSTONE ROAD AND LEFT INTO CORNER STREET PROCEED AND TURN PROCEED TO PASS MARBURG AND TURN LEFT INTO NELSON MANDELA DRIVE PICK AND DROP ALONG THE WAY TURN RIGHT INTO RYDER STREET ANOTHER RIGHT INTO DENNIS SHEPSTONE ROAD AND LEFT INTO CORNER STREET PROCEED AND TURN RIGHT INTO BAZLEY CROSS R102 AND TURN LEFT INTO SINCLAIR ROAD PICK AND DROP INTO ORIBI PLAZA THEN PROCEED INTO AIKEN STREET TURN LEFT ON NELSON MANDELA DRIVE THEN RIGHT INTO RYDER STREET PROCEED INTO PORT SHEPSTONE TAXI RANK AND RETURN BACK USING THE SAME ROUTES AS

12.4 KZPREBC2717111 - MURCHISON (OBIBLELATS) TO PORT SHEPSTONE

FROM MURCHISON TAXI RANK TURN LEFT INTO MAIN HARDING ROAD AND TURN LEFT INTO P262 ORIBI FLATS PICK AND DROP PROCEED TO IDWALA MILLS AND RETURN AND TURN LEFT INTO MAIN HARDING ROAD PROCEED TO MARBURG TURN LEFT TO NELSON MANDELA DRIVE.

12.5 KZPRERC2717160 - MURCHISON (MADAKANE) TO PORT SHEPSTONE

> FROM MURCHISON TAXI RANK TURN RIGHT INTO MAIN HARDING ROAD THEN LEFT INTO D1098 INTO MADAKANE AREA PICK AND DROP ALONG THE IFHOM MURICULOUN LAXI HAMK LUHIN HIGHT INTO MAIN HAHDING HOAD THEN LEFT INTO D1098 INTO MADAKANE AREA PICK AND DROP ALONG THE WAY AND RETURN BACK INTO HARDING MAIN ROAD TURN RIGHT PROCED INTO MARBURG PICK AND DROP, TURN LEFT INTO NELSON MANDELA DRIVE PICK AND DROP ALONG THE WAY TURN RIGHT INTO RYDER STREET ANOTHER RIGHT INTO DENNIS SHEPSTONE ROAD LEFT INTO CORNER STREET PROCEED AND TURN RIGHT INTO BAZLEY CROSS R102 AND TURN LEFT INTO SINCLAIR ROAD PICK AND DROP INTO ORIBI PLAZA THEN PROCEED INTO AIKEN STREET TURN LEFT ON NELSON MANDELA DRIVE THEN RIGHT IN RYDER STREET PROCEED INTO PORT SHEPSTONE TAXI RANK AND RETURN BACK USING THE SAME ROUTES AS DESCRIBED.

12.6 KZPRERC2717209 - MURCHISON (JESUS) TO PORT SHEPSTONE

> FROM MURCHISON TAXI RANK TURN LEFT INTO MAIN HARDING ROAD AND TURN LEFT INTO KWANGWARE PROCEEDING INTO JESUS LOCATION PICK FROM MURCHISON 1AXI HARK TORN LEFT INTO MAIN HARDING HOAD AND TORN LEFT INTO KWANGWABE PROCEEDING INTO JESUS LOCATION PIOL AND DROP INTO SASTI ROAD AND TURN LEFT INTO MAILSON MANDELA DRIVE PICK AND DROP ALONG THE WAY TURN RIGHT INTO RYDER STREET ANOTHER RIGHT INTO DENNIS SHEPSTONE ROAD AND LEFT INTO CORNER STREET PROCEED AND TURN RIGHT INTO BAZLEY CROSS R102 AND TURN LEFT INTO SINCLAIR ROAD PICK AND DROP INTO ORIBI PLAZA THEN PROCEED INTO AIKEN STREET TURN LEFT ON NELSON MANDELA DRIVE THEN RIGHT INTO RYDER STREET PROCEED INTO PORT SHEPSTONE TAXI RANK AND RETURN BACK USING THE SAME ROUTES AS DESCRIBED.

12.7 KZPRERC2717258 - MURCHISON TO (MBOTSHA) TO PORT SHEPSTONE (ALTERNATIVE)

FROM MURCHISON TAXI RANK TURN LEFT INTO MAIN HARDING ROAD AND TURN RIGHT INTO D1014 PICK AND DROP PROCEED INTO MBOTSHA PASSING MGANKA AND TURN BACK INTO MAIN HARDING ROAD PROCEED INTO MARBURG TURN LEFT INTO NELSON MANDELA DRIVE AND PICK AND DROP ALONG THE WAY TURN RIGHT INTO RYDER STREET ANOTHER RIGHT INTO DENNIS SHEPSTONE ROAD AND LEFT INTO CORNER STREET PROCEED AND TURN RIGHT INTO BAZLEY CROSS R102 AND TURN LEFT INTO SINCLAIR ROAD PICK AND DROP INTO ORIBI PLAZA THEN PROCEED INTO AIKEN STREET TURN LEFT ON NELSON MANDELA DRIVE THEN RIGHT INTO RYDER STREET PROCEED INTO PORT SHEPSTONE TAXI RANK AND RETURN BACK USING THE SAME ROUTES AS DESCRIBED.

12.8 KZPRERC2717307 - MURCHISON TO IZINGOLWENI

MURCHISON TAXI RANK TURN RIGHT INTO MAIN HARDING ROAD AND PROCEED ALONG MAIN HARDING ROAD DROP ALONG THE WAY TURN LEFT INTO IZINGOLWENI AND RIGHT P284 IZINGOLWENI TAXI RANK. RETURN BACK WITH NO PASSENGER USING THE SAME ROUTES AS DESCRIBED.

KZPRERC2717356 - MURCHISON TO PORT SHEPSTONE 12.9

> FROM MURCHISON TAXI RANK TURN LEFT INTO MAIN HARDING ROAD PICK AND DROP MAVESHE. CROSS ROADS, NKONKA, KWASTHOLE, KING FHOM MURCHISON TAXI HANK TURN LEFT INTO MAIN HARDING HOAD PICK AND DROP MAYESHE, CHOSS HOADS, NKONKA, KWASTHOLE, KING, MASHEMBENI, GANYAZA, NDUNENI, NOBAMBA, JOJI, ABC, NGWABE, NYENYEZI, MERLEWOOD, MARBURG PROCEED ALONG TURN LEFT INTO NELSON MANDELA DRIVE PICK AND DROP ALONG THE WAY TURN RIGHT INTO RYDER STREET ANOTHER RIGHT INTO DENNIS SHEPSTONE ROAD AND LEFT INTO CORNER STREET PROCEED AND TURN RIGHT INTO BAZLEY CROSS R102 AND TURN LEFT INTO SINCLAIR ROAD PICK AND DROP INTO ORIBI PLAZA THEN PROCEED INTO AIKEN STREET TURN LEFT ON NELSON MANDELA DRIVE THEN RIGHT INTO RYDER STREET PORT SHEPSTONE TAXI RANK AND RETURN BACK USING THE SAME ROUTES AS DESCRIBED WITH PASSENGERS

KZPRERC2717405 - MURCHISON (ILLOVO MILLS) TO PORT SHEPSTONE

FROM MURCHISON TAXI RANK LEFT INTO MAIN HARDING ROAD PROCEED INTO MARBURG PICK AND DROP TURN LEFT INTO LEFT INTO P464
PROCEED INTO ILLOVO MILLS AND TURN LEFT INTO PELICAN ROAD AND TURN RIGHT INTO ALBERSVILLE ROAD AND LEFT INTO MEMORIAL ROAD
PROCEED INTO REYNOLDS STREET AND TURN RIGHT INTO NELSON MANDELA DRIVE PICK AND DROP ALONG THE WAY TURN RIGHT INTO RYDER
STREET ANOTHER RIGHT INTO DENNIS SHEPSTONE ROAD AND LEFT INTO CORNER STREET PROCEED AND TURN RIGHT INTO BAZLEY CROSS R102
AND TURN LEFT INTO SINCLAIR ROAD PICK AND DROP INTO ORIBI PLAZA THEN PROCEED INTO AIKEN STREET TURN LEFT INTO -NELSON MANDELA
DRIVE THEN RIGHT INTO RYDER STREET PROCEED INTO PORT SHEPSTONE TAXI RANK AND RETURN BACK USING THE SAME ROUTES AS DESCRIBED.



LGKZNG43-2023-JAN

**REGION: ALL** 

12.11 KZPRERC2717454 - MURCHISON (MKHOLOMBE) TO PORT SHEPSTONE

FROM MURCHISON TAXI RANK TURN LEFT INTO MAIN HARDING ROAD AND TURN LEFT INTO MKHOLOMBE RETURN BACK INTO CROSS MAIN HARDING ROAD INTO PALM ROAD (MERLEWOOD) AND TURN RIGHT (UNKNOWN ROAD) BACK INTO MAIN HARDING ROAD PROCEED TO PASS MARBURG AND TURN LEFT INTO NELSON MANDELA DRIVE PICK AND DROP ALONG THE WAY TURN RIGHT INTO RYDER STREET ANOTHER RIGHT INTO DENNIS SHEPSTONE ROAD AND LEFT INTO CORNER STREET PROCEED AND TURN RIGHT INTO BAZLEY CROSS R102 AND TURN LEFT INTO SINCLAIR ROAD PICK AND DROP INTO ORIBI PLAZA THEN PROCEED INTO AIKEN STREET TURN LEFT ON NELSON MANDELA DRIVE THEN RIGHT INTO RYDER STREET PROCEED INTO PORT SHEPSTONE TAXI RANK AND RETURN BACK USING THE SAME ROUTES AS DESCRIBED.



LGKZNG43-2023-JAN

**REGION: ALL** 

Application Number: APP0149379

3)

Applicant: DI BUTHELEZI ID NO. 5503295400087 Association: BERGVILLE TAXI ASSOCIATION

Gazette Number: LGKZNG43-2023-JAN 2)

Applicant Address: 4) PO BOX 397 BERGVILLE KWAZULU-NATAL

3350

Existing Licence Holder: NOT APPLICABLE ID NO. NOT APPLICABLE 5)

**Existing Licence Holder Address:** NOT APPLICABLE 6)

Type of application: INCREASE IN CARRYING CAPACITY AND COV 7)

Vehicle Type: MIDIBUS 9) Region: UTHUKELA

11)

Operating Licence Number: LGKZN0303001337 8)

1 X 22 (SEATED) + 0 (STANDING) 10)

12.1

2202F72202ER00047602 - ZWELISHA- BERGVILLE
FROM ZWELISHA TAXI RANK, STRAIGHT WITH P288, TURN RIGHT TO A32886 TO RESERVE B AND RETURN, JOIN D1378, TURN RIGHT TO D1379 AND
JOIN P288, TURN RIGHT TO P340, TURN LEFT TO KINGSWAY, TURN RIGHT TO TATHAM, TURN LEFT TO WEST STREET, LEFT TO BERGVILLE TAXI RANK,
DIRECT AND RETURN ON THE SAME ROUTE.



LGKZNG43-2023-JAN

1)	Application Number: APP0149381	2)	Gazette Number: LGKZNG43-2023-JAN
3)	Applicant: ZM MSIYA	4)	Applicant Address:
'	ID NO. 7710035596086	,	P O BOX 810
	Association: IXOPO & DISTRICT TAXI ASSOCIATION		IXOPO KWA-ZULU NATAL
			3276
5)	Existing Licence Holder: NOT APPLICABLE  ID NO. NOT APPLICABLE	6)	Existing Licence Holder Address: NOT APPLICABLE
	ID NO. NOT APPLICABLE		NOT APPLICABLE
7)	Type of application: NEW OPERATING LICENCE	8)	Operating Licence Number: NOTAVAILABLE
9)	Vehicle Type: MINIBUS	10)	1 X 15 (SEATED) + 0 (STANDING)
11)	Region: HARRY GWALA		
12.1	22069U22068T10051090 - IXOPO TO PIETERMARITZBURG		
	FROM IXOPO RANK, TURN RIGHT INTO P312 ROAD, TURN TO LEFT P5-2 RO. RICHMOND, THORNVILLE INTO ALEXANDER ROAD, PIETERMARITZBURG TL TURN RIGHT INTO LANGALIBALELE (LONGMARKET) STREET, TURN LEFT IN TAXI RANK AND RETURN TO IXOPO USING THE SAME ROUTE.	JRN LEFT	DURBAN ROAD - CHIEF ALBERT LUTHULI (COMMERCIAL) STREET,
12.2	22069U22069U00051091 - IXOPO TO BLAZIUS STORE		
	FROM IXOPO TAXI RANK, TURN RIGHT INTO P 312, TURN LEFT TO P23–1 PADROPPING OF PASSENGERS AND RETURN TO IXOPO TAXI RANK USING TH		
12.3	22069U22069U00051092 - IXOPO TO HIGHFLATS		
	FROM IXOPO TAXI RANK TURN RIGHT INTO P312 ROAD, AFTER 2KM TURN I TURN LEFT INTO THE HIGHFLATS TAXI RANK. PICKING-UP AND DROPPING		
12.4	SAME ROUTE AS THE FORWARD ROUTE.  22069U22069U00051094 - IXOPO TO EMASAMINI		
12.4		1 0040	ADOLIT OF MATURN DIQUIT INTO DAVA DOAD OD ALTERNATIVE
	FROM IXOPO TAXI RANK RIGHT INTO P312 ROAD 1KM TURN LEFT INTO P23 ROAD P507 INTO P531 TO HELLA ROAD OR D166 SODO STORE OR D232 GO ALONG THE ROUTE. RETURN TO IXOPO USING THE SAME ROUTE		
12.5	22069U22069U00051095 - IXOPO TO HLANGANANI		
	FROM IXOPO TAXI RANK TURN RIGHT INTO P312 ROAD AFTER 1 KM TURN I HLANGANANI,P507,P114,D295. PICKING AND DROPPING OF PASSENGERS A		
12.6	22069U22069U00051096 - IXOPO TO LUFAFA		
	FROM IXOPO TAXI RANK TURN RIGHT INTO P23-1 ROAD AFTER 15KM TURN	RIGHT I	NTO D64 ROAD AND ALTERNATIVE ROAD INTO LUFAFA A3394,
12.7	A3391 AND A3390 INTO LUFAFA. PICKING AND DROPPING PASSENGERS AL 22069U22069U00051097 - IXOPO TO MADZIKANE	ONG THE	ROUTE. RETURN TO IXOPO IS THE SAME ROUTE.
12.7			2 2004 DO 12 1001 T 201/11 ON THE DOC 10 10 THE THE
	FROM IXOPO TAXI RANK TURN RIGHT INTO P312 ROAD AFTER 1KM TURN L P122 ROAD AND 6KM INTO P46 ROAD TO P8-3 ROAD TURN LEFT FROM P89 PASSENGERS), PROCEEDING INTO D141 ROAD TO MADZIKANE LOCATION. IXOPO USING THE SAME ROUTE AS FORWARD ROUTE.	ROAD IN	TO CREIGHTON VILLAGE (PICKING AND DROPPING OF
12.8	22069U22069U00051098 - IXOPO TO MAHEHLE		
	FROM IXOPO TAXI RANK, TURN RIGHT INTO P312 ROAD AFTER 1KM TURN I ROAD AFTER ABOUT 8KM ON P122 TURN LEFT INTO D380 ROAD 3KM TURN PASSENGERS ALONG THE ROUTE. RETURN TO IXOPO USING THE SAME RO	RIGHT IN	O P23?1 ROADAMD AFTER ABOUT 30KM TURN LEFT INTO P122 NTO D724 ROAD TO MAHEHLE. PICKING ND DROPPING OF
12.9	22069U22069U00051099 - IXOPO TO EMAZABEKWENI	0012.	
	IXOPO TO EMAZABEKWENI TURN RIGHT INTO P312 ROAD FROM P 312 ROA	D TURN	RIGHT INTO P222 ROAD ABOUT 20KM TURN RIGHT INTO P112
	ROAD ABOUT 8KM TURN RIGHT INTO A2350 ROAD OR LEFT INTO D960 ROA IXOPO USING THE SAME ROUTE.	D.PICKIN	IG AND DROPPING PASSENGERS ALONG THE ROUTE. RETUN TO
12.10	22069U22069U00051100 - IXOPO TO NOKWEJA		
	FROM IXOPO TAXI RANK TURN LEFT INTO P312 ROAD TURN INTO P408 RO 10KM AND TURN LEFT INTO P112 ROAD, PROCEED ABOUT 10KM AND TURN PASSENGERS ALONG THE ROUTE. RETURN TO IXOPO USING THE SAME RO	N LEFT IN	
12.11	22069U22069U00051102 - IXOPO TO SANDANEZWE FARM		
	FROM IXOPO TAXI RANK, TURN RIGHT INTO P312 ROAD AND TURN LEFT IN INTO D818 TO SANDANEZWE FARM. NO PICKING AND DROPPING PASSENG		
12.12	22069U2206A010051101 - IXOPO TO RICHMOND FROM IXOPO TAXI RANK TURN RIGHT INTO P312 AFTER 1KM TURN LEFT IN PROCEED TO SHEPTONE STREET AND NELSON STREET TAXI RANKS. NO F IXOPO USING THE SAME ROUTE.		
12.13	22069U2206LS10051133 - IXOPO TAXI RANK TO DURBAN.		
	FROM IXOPO RANK, TURN RIGHT INTO P312 ROAD, TURN TO LEFT P5-2 RO. THORNVILLE INTO DURBAN ROAD, INTO N3, PASS TOLLGATE, INTO OLD DULEFT INTO WEST STREET, LEFT INTO BROOK STREET RANK 68B. OFFLOAD	JTCH RO	AD, LEFT INTO MARKET STREET, PASS BEREA RAILWAY STATION,
12.14	22069U3202D410051093 - IXOPO TO UMZIMKULU		
	FROM IXOPO TAXI RANK TURN THE LEFT INTO P312 ROAD AFTER 2KM TUR TUN LEFT INTO UMZIMKULU TAXI RANK. PICKING AND DROPPING OF PASS ROUTE		
	1		



LGKZNG43-2023-JAN

	Province of F	(waZulu-Natal		REGION: ALL	
1)	Application Number: APP0149383	}	2)	Gazette Number: LGKZNG43-2023-JAN	
3)	Applicant: JT THANGO ID NO. 6805035525084 Association: NQUTHU DISTRICT	PIONEERS TAXI ASSOC.	4)	Applicant Address: P.O BOX 436 NQUTHU	
5)	Existing Licence Holder: NOT AP ID NO. NOT APPLICABLE	PLICABLE	6)	3135 Existing Licence Holder Address: NOT APPLICABLE	
7)	Type of application: NEW OPERA	TING LICENCE	8)	Operating Licence Number: NOTAVAILABLE	
9)	Vehicle Type: MINIBUS Region: UMZINYATHI		10)	1 X 14 (SEATED) + 0 (STANDING)	
11)	2207GY2207BP10047658 - NQUTHU	TO DUNDEE	,		
		36/2 INTO R68, LEFT INTO R33 INTO	VICTORIA STE	REET, RIGHT INTO SMITH STREET INTO DUNDEE TAXI RANK AND	
12.2	2207GY2207GY00047664 - NQUTU T FROM NQUTHU TAXI RANK INTO AN ALONG THE FOWARD ROUTE IN RE	ID ALONG R68 AND AND TURN RIG	iHT INTO P16/3	TO P32 KWABALOYI QHUDENI AND RETURN TO NQUTHU WITH	
12.3	2207GY2207GY00047665 - SIBONGIL FROM SIBONGILE ALONG L1993 INT		HU TAXI RANK	AND RETURN.	
12.4	2207GY2207GY00047666 - MABULUL FROM MABULULWANE SUB TAXI RA		R68 AND PROC	CEED TO NOUTHU TAXI RANK AND RETURN.	
12.5	2207GY2207GY00047672 - ZICOLE T FROM KWAMBATHA TRADING STOF FORWARD ROUTE IN REVERSE.		INTO P54 AND	PROCEED TO NOUTHU TAXI RANK AND RETURN ALONG THE	
12.6	2207GY2207GY00047673 - ST. AUGU FROM AUGUSTINE'S SCHOOL INTO ROUTE IN RESERVE.		8 AND PROCE	ED TO NQUTHU TAXI RANK AND RETURN ALONG THE FORWARD	
12.7	2207GY2207GY00047674 - SILUTSHA FROM SILUTSHANA SUB RANK INTO		(I RANK AND R	ETURN ALONG THE FORWARD ROUTE IN RESERVE	
12.8	2207GY2207GY00047675 - HLATHI D FROM HLATHI DAM SUB RANK INTO		I RANK AND RI	ETURN ALONG THE FORWARD ROUTE IN RESERVE.	
12.9	2207GY2207GY00047676 - ISANDLW FROM ISANDLWANA SUB RANK INT FORWARD ROUTE IN REVERSE.		O R68 AND PR	OCEED TO NQUTHU TAXI RANK AND RETURN ALONG THE	
12.10	2207GY2207GY00047678 - NCEPHEN FROM NCEPHENI SUB TAXI RANK IN ROUTE IN RESERVE.		68 AND PROCE	EED TO NQUTHU TAXI RANK AND RETURN ALONG THE FORWARD	
12.11	2207GY2207GY00050375 - MABULUL FROM MABULULWANE SUB TAXI RA		R68 AND PROC	EED TO NQUTHU TAXI RANK AND RETURN.	
12.12	2207GY2207GY00050409 - HLAZAKA FROM HLAZAKAZI SUB TAXI RANK I		AND PROCEED	) TO NQUTHU TAXI RANK AND RETURN.	
12.13	2207GY2207GY00050410 - MBOKOD FROM MBOKODWE TO NQUTHU INT	WENI TO NQUTU O AND ALONG L1992, INTO R68 PR	OCEED TO NO	UTHU TAXI RANK AND RETURN.	
12.14	2207GY2207GY00050411 - GRACE S FROM GRACE SUB RANK INTO AND		IK AND RETUF	RN.	
12.15	2207GY2207GY00050412 - GRACE S FROM GRACE SUB RANK, INTO AND		O P251 AND PF	ROCEED TO NZIMANDE MINE AND RETURN.	
12.16	2207GY2207GY00050413 - GRACE S FROM GRACE SUB RANK, INTO AND		O P251 AND PF	ROCEED TO NZIMANDE MINE AND RETURN.	
12.17	2207GY2207GY00050414 - GRACE S FROM GRACE SUB RANK TO MOND				
12.18	2207GY2207GY00050415 - GRACE S FROM GRACE SUB RANK TO DUNDI STREET, INTO THE DUNDEE TAXI R	EE, INTO AND ALONG P54, LEFT INT	TO AND ALONG	G P34-2, INTO P33 INTO VICTORIA STREET, RIGHT INTO SMITH	
12.19		2207GY2207GY00050416 - GRACE SUB TO VRYHEID FROM GRACE SUB RANK TO VRYHEID, INTO AND ALONG P54, RIGHT INTO AND ALONG P34-2, INTO KERK -CHURCH STREET, TO THE VRYHEID TAXI			
12.20	2207GY2207GY00050417 - GRACE SUB TO KINGSLEY FROM GRACE SUB RANK TO KINGSLEY, INTO AND ALONG P54 TO BLOODRIVER, LEFT INTO P34-2, INTO P33, LEFT INTO KINGSLEY, INTO AN APPROVED TAXI RANK AND RETURN.				
12.21	2207GY2207GY00050418 - GRACE S FROM GRACE SUB TAXI RANK, INTO		AND PROCEE	O TO UTRECHT, LEFT INTO UTRECHT TAXI RANK AND RETURN.	
12.22	2207GY2207J510047659 - NQUTU TO NONDWENI TAXI RANK ALONG MAIN ROAD (P36-2 AND RETURN ALONG THE FORWARD ROUTE IN REVERSE.(PICKING UP AND SETTING DOWN PASSENGERS EN ROUTE.				
12.23	2207GY2207J510047669 - NQUTHU 1 FROM NQUTHU TO EMONDLO TAXI ROUTE AND RETURN ALONG THE F	RANK ALONG P54, TURN OFF AT MA	ASONDO CROS	SSING WHICH BECOMES R9 PICKING UP AND DROPPING OFF EN	
12.24		-2,LEFT INTO R48(P59-4) AND PROC		DLO - VRYHEID ROAD CROSSING WHICH IS R17, TURN LEFT INTO ID TURN LEFT INTO VRYHEID TAXI RANK AND RETURN ALONG	



LGKZNG43-2023-JAN

1)	Application Number: APP0149385	2)	Gazette Number: LGKZNG43-2023-JAN			
	Applicant: IL SHABALALA ID NO. 7706115251089	4)	Applicant Address: PO BOX 436			
	Association: NQUTHU DISTRICT PIONEERS TAXI ASSOC.		NQUTHU			
			KWAZULU NATAL 3135			
	Existing Licence Holder: NOT APPLICABLE	6)	Existing Licence Holder Address:			
	ID NO. NOT APPLICABLE		NOT APPLICABLE			
'	Type of application: NEW OPERATING LICENCE	8)	Operating Licence Number: NOTAVAILABLE			
-,	Vehicle Type: MINIBUS Region: UMZINYATHI	10)	1 X 15 (SEATED) + 0 (STANDING)			
12.1	2207GY2207BP10047658 - NQUTHU TO DUNDEE					
	FROM NQUTHU TAXI RANK, INTO P36/2 INTO R68, LEFT INTO R33 INTO VICT RETURN TO NQUTHU ALONG THE FORWARD ROUTE IN REVERSE.	TORIA ST	REET, RIGHT INTO SMITH STREET INTO DUNDEE TAXI RANK AND			
12.2	2207GY2207GY00047664 - NQUTU TO QHUDENI FROM NQUTHU TAXI RANK INTO AND ALONG R68 AND AND TURN RIGHT IN ALONG THE FOWARD ROUTE IN REVERSE.	NTO P16/	3 TO P32 KWABALOYI QHUDENI AND RETURN TO NQUTHU WITH			
12.3	2207GY2207GY00047665 - SIBONGILE TO NQUTU FROM SIBONGILE ALONG L1993 INTO R68 AND PROCEED INTO NQUTHU TA	XI RANK	AND RETURN.			
12.4	2207GY2207GY00047666 - MABULULWANE TO NQUTU FROM MABULULWANE SUB TAXI RANK INTO AND ALONG D1297 INTO R68 A	ND PRO	CEED TO NQUTHU TAXI RANK AND RETURN.			
12.5	2207GY2207GY00047672 - ZICOLE TO NQUTU FROM KWAMBATHA TRADING STORE INTO AND ALONG D1347,RIGHT INTO FORWARD ROUTE IN REVERSE.	P54 AND	PROCEED TO NQUTHU TAXI RANK AND RETURN ALONG THE			
12.6	2207GY2207GY00047673 - ST. AUGUSTINE TO NQUTU FROM AUGUSTINE'S SCHOOL INTO AND ALONG D1361,RIGHT INTO R68 ANI ROUTE IN RESERVE.	D PROCE	EED TO NQUTHU TAXI RANK AND RETURN ALONG THE FORWARD			
12.7	2207GY2207GY00047674 - SILUTSHANA TO NQUTU FROM SILUTSHANA SUB RANK INTO AND ALONG R68 TO NQUTHU TAXI RAI	NK AND F	RETURN ALONG THE FORWARD ROUTE IN RESERVE			
12.8	2207GY2207GY00047675 - HLATHI DAM TO NQUTU FROM HLATHI DAM SUB RANK INTO AND ALONG R68 TO NQUTHU TAXI RAN	NK AND F	EETURN ALONG THE FORWARD ROUTE IN RESERVE.			
12.9	2207GY2207GY00047676 - ISANDLWANA TO NQUTHU FROM ISANDLWANA SUB RANK INTO AND ALONG P58,TURN LEFT INTO R68 FORWARD ROUTE IN REVERSE.	3 AND PR	OCEED TO NQUTHU TAXI RANK AND RETURN ALONG THE			
12.10	2207GY2207GY00047678 - NCEPHENI TO NQUTU FROM NCEPHENI SUB TAXI RANK INTO AND ALONG P58,TURN INTO R68 AN ROUTE IN RESERVE.	ID PROC	EED TO NQUTHU TAXI RANK AND RETURN ALONG THE FORWARD			
12.11	2207GY2207GY00050375 - MABULULWANE TO NQUTU FROM MABULULWANE SUB TAXI RANK INTO AND ALONG D1297 INTO R68 A	ND PRO	CEED TO NQUTHU TAXI RANK AND RETURN.			
12.12	2207GY2207GY00050409 - HLAZAKAZI TO NQUTHO FROM HLAZAKAZI SUB TAXI RANK INTO AND ALONG D1362, INTO R68 AND I	PROCEE	D TO NQUTHU TAXI RANK AND RETURN.			
12.13	2207GY2207GY00050410 - MBOKODWENI TO NQUTU FROM MBOKODWE TO NQUTHU INTO AND ALONG L1992, INTO R68 PROCEI	ED TO NO	QUTHU TAXI RANK AND RETURN.			
12.14	2207GY2207GY00050411 - GRACE SUB TO NQUTU FROM GRACE SUB RANK INTO AND ALONG P53 TO NQUTHU TAXI RANK AN	ID RETU	RN.			
12.15	2207GY2207GY00050412 - GRACE SUB TO NZIMANDE FROM GRACE SUB RANK, INTO AND ALONG P54, INTO R34, RIGHT INTO P25	51 AND P	ROCEED TO NZIMANDE MINE AND RETURN.			
12.16	2207GY2207GY00050413 - GRACE SUB TO NZIMANDE FROM GRACE SUB RANK, INTO AND ALONG P54, INTO R34, RIGHT INTO P25	51 AND P	ROCEED TO NZIMANDE MINE AND RETURN.			
12.17	2207GY2207GY00050414 - GRACE SUB TO MONDLO FROM GRACE SUB RANK TO MONDLO ALONG P411 AND RETURN.					
12.18	2207GY2207GY00050415 - GRACE SUB TO DUNDEE FROM GRACE SUB RANK TO DUNDEE, INTO AND ALONG P54, LEFT INTO AN STREET, INTO THE DUNDEE TAXI RANK AND RETURN.	ND ALON	G P34-2, INTO P33 INTO VICTORIA STREET, RIGHT INTO SMITH			
12.19	2207GY2207GY00050416 - GRACE SUB TO VRYHEID FROM GRACE SUB RANK TO VRYHEID, INTO AND ALONG P54, RIGHT INTO A RANK AND RETURN,	AND ALO	ING P34-2, INTO KERK -CHURCH STREET, TO THE VRYHEID TAXI			
12.20	2207GY2207GY00050417 - GRACE SUB TO KINGSLEY FROM GRACE SUB RANK TO KINGSLEY, INTO AND ALONG P54 TO BLOODR APPROVED TAXI RANK AND RETURN.	2207GY2207GY00050417 - GRACE SUB TO KINGSLEY FROM GRACE SUB RANK TO KINGSLEY, INTO AND ALONG P54 TO BLOODRIVER, LEFT INTO P34-2, INTO P33, LEFT INTO KINGSLEY, INTO AN				
12.21	2207GY2207GY00050418 - GRACE SUB TO UTRECHT FROM GRACE SUB TAXI RANK, INTO AND ALONG P54, INTO R34 (P41), AND	PROCEE	ED TO UTRECHT, LEFT INTO UTRECHT TAXI RANK AND RETURN.			
12.22	2207GY2207J510047659 - NQUTU TO NONDWENI FROM NQUTHU TAXI RANK TO NONDWENI TAXI RANK ALONG MAIN ROAD ( UP AND SETTING DOWN PASSENGERS EN ROUTE.	P36-2 AN	ID RETURN ALONG THE FORWARD ROUTE IN REVERSE.(PICKING			
12.23	2207GY2207J510047669 - NQUTHU TO EMONDLO FROM NQUTHU TO EMONDLO TAXI RANK ALONG P54, TURN OFF AT MASONDO CROSSING WHICH BECOMES R9 PICKING UP AND DROPPING OFF EN ROUTE AND RETURN ALONG THE FORWARD ROUTE IN REVERSE.					
12.24	2207J52207J500047660 - NONDWENI TO VRYHEID FROM NONDWENI INTO ALONG P63-2,LEFT INTO R48(P59-4) AND PROCEED R34 AND PROCEED INTO AND ALONG EAST STREET,LEFT INTO CHURCH S'FORWARD ROUTE IN RESERVE.					



LGKZNG43-2023-JAN

1)	Application Number: APP0149386	2)	Gazette Number: LGKZNG43-2023-JAN		
	Applicant: HJD MKHONZA ID NO. 5002050722082 Association: NQUTHU DISTRICT PIONEERS TAXI ASSOC.	4)	Applicant Address: P O BOX 436 NQUTHU KWA-ZULU NATAL		
	Existing Licence Holder: NOT APPLICABLE ID NO. NOT APPLICABLE	6)	3135  Existing Licence Holder Address:  NOT APPLICABLE		
1 '	Type of application: NEW OPERATING LICENCE	8)	Operating Licence Number: NOTAVAILABLE		
-,	Vehicle Type: MINIBUS	10)	1 X 14 (SEATED) + 0 (STANDING)		
<u> </u>	Region: UMZINYATHI				
12.1	2207GY2207BP10047658 - NQUTHU TO DUNDEE FROM NQUTHU TAXI RANK, INTO P36/2 INTO R68, LEFT INTO R33 INTO VICT RETURN TO NQUTHU ALONG THE FORWARD ROUTE IN REVERSE.	ORIA ST	REET, RIGHT INTO SMITH STREET INTO DUNDEE TAXI RANK AND		
12.2	2207GY2207GY00047664 - NQUTU TO QHUDENI FROM NQUTHU TAXI RANK INTO AND ALONG R68 AND AND TURN RIGHT IN ALONG THE FOWARD ROUTE IN REVERSE.	NTO P16/	3 TO P32 KWABALOYI QHUDENI AND RETURN TO NQUTHU WITH		
12.3	2207GY2207GY00047665 - SIBONGILE TO NQUTU FROM SIBONGILE ALONG L1993 INTO R68 AND PROCEED INTO NQUTHU TA	XI RANK	AND RETURN.		
12.4	2207GY2207GY00047666 - MABULULWANE TO NQUTU FROM MABULULWANE SUB TAXI RANK INTO AND ALONG D1297 INTO R68 A	ND PRO	CEED TO NQUTHU TAXI RANK AND RETURN.		
12.5	2207GY2207GY00047672 - ZICOLE TO NQUTU FROM KWAMBATHA TRADING STORE INTO AND ALONG D1347,RIGHT INTO FORWARD ROUTE IN REVERSE.	P54 AND	PROCEED TO NQUTHU TAXI RANK AND RETURN ALONG THE		
12.6	2207GY2207GY00047673 - ST. AUGUSTINE TO NQUTU FROM AUGUSTINE'S SCHOOL INTO AND ALONG D1361,RIGHT INTO R68 AN ROUTE IN RESERVE.	D PROCE	EED TO NQUTHU TAXI RANK AND RETURN ALONG THE FORWARD		
12.7	2207GY2207GY00047674 - SILUTSHANA TO NQUTU FROM SILUTSHANA SUB RANK INTO AND ALONG R68 TO NQUTHU TAXI RAI	NK AND F	RETURN ALONG THE FORWARD ROUTE IN RESERVE		
12.8	2207GY2207GY00047675 - HLATHI DAM TO NQUTU FROM HLATHI DAM SUB RANK INTO AND ALONG R68 TO NQUTHU TAXI RAN	IK AND F	ETURN ALONG THE FORWARD ROUTE IN RESERVE.		
12.9	2207GY2207GY00047676 - ISANDLWANA TO NQUTHU FROM ISANDLWANA SUB RANK INTO AND ALONG P58,TURN LEFT INTO R68 FORWARD ROUTE IN REVERSE.	3 AND PR	OCEED TO NQUTHU TAXI RANK AND RETURN ALONG THE		
12.10	2207GY2207GY00047678 - NCEPHENI TO NQUTU FROM NCEPHENI SUB TAXI RANK INTO AND ALONG P58,TURN INTO R68 AN ROUTE IN RESERVE.	ID PROC	EED TO NQUTHU TAXI RANK AND RETURN ALONG THE FORWARD		
12.11	2207GY2207GY00050375 - MABULULWANE TO NQUTU FROM MABULULWANE SUB TAXI RANK INTO AND ALONG D1297 INTO R68 A	ND PRO	CEED TO NQUTHU TAXI RANK AND RETURN.		
12.12	2207GY2207GY00050409 - HLAZAKAZI TO NQUTHO FROM HLAZAKAZI SUB TAXI RANK INTO AND ALONG D1362, INTO R68 AND	PROCEE	D TO NQUTHU TAXI RANK AND RETURN.		
12.13	2207GY2207GY00050410 - MBOKODWENI TO NQUTU FROM MBOKODWE TO NQUTHU INTO AND ALONG L1992, INTO R68 PROCE	ED TO NO	QUTHU TAXI RANK AND RETURN.		
12.14	2207GY2207GY00050411 - GRACE SUB TO NQUTU FROM GRACE SUB RANK INTO AND ALONG P53 TO NQUTHU TAXI RANK AN	D RETU	RN.		
12.15	2207GY2207GY00050412 - GRACE SUB TO NZIMANDE FROM GRACE SUB RANK, INTO AND ALONG P54, INTO R34, RIGHT INTO P29	51 AND P	ROCEED TO NZIMANDE MINE AND RETURN.		
12.16	2207GY2207GY00050413 - GRACE SUB TO NZIMANDE FROM GRACE SUB RANK, INTO AND ALONG P54, INTO R34, RIGHT INTO P29	51 AND P	ROCEED TO NZIMANDE MINE AND RETURN.		
12.17	2207GY2207GY00050414 - GRACE SUB TO MONDLO FROM GRACE SUB RANK TO MONDLO ALONG P411 AND RETURN.				
12.18	2207GY2207GY00050415 - GRACE SUB TO DUNDEE FROM GRACE SUB RANK TO DUNDEE, INTO AND ALONG P54, LEFT INTO AN STREET, INTO THE DUNDEE TAXI RANK AND RETURN.	ND ALON	G P34-2, INTO P33 INTO VICTORIA STREET, RIGHT INTO SMITH		
12.19	2207GY2207GY00050416 - GRACE SUB TO VRYHEID FROM GRACE SUB RANK TO VRYHEID, INTO AND ALONG P54, RIGHT INTO RANK AND RETURN,	AND ALO	NG P34-2, INTO KERK –CHURCH STREET, TO THE VRYHEID TAXI		
12.20	2207GY2207GY00050417 - GRACE SUB TO KINGSLEY FROM GRACE SUB RANK TO KINGSLEY, INTO AND ALONG P54 TO BLOODR APPROVED TAXI RANK AND RETURN.	IVER, LE	FT INTO P34-2, INTO P33, LEFT INTO KINGSLEY, INTO AN		
12.21	2207GY2207GY00050418 - GRACE SUB TO UTRECHT FROM GRACE SUB TAXI RANK, INTO AND ALONG P54, INTO R34 (P41), AND	PROCEE	D TO UTRECHT, LEFT INTO UTRECHT TAXI RANK AND RETURN.		
12.22	2207GY2207J510047659 - NQUTU TO NONDWENI FROM NQUTHU TAXI RANK TO NONDWENI TAXI RANK ALONG MAIN ROAD ( UP AND SETTING DOWN PASSENGERS EN ROUTE.	P36-2 AN	D RETURN ALONG THE FORWARD ROUTE IN REVERSE.(PICKING		
12.23	2207GY2207J510047669 - NQUTHU TO EMONDLO FROM NQUTHU TO EMONDLO TAXI RANK ALONG P54, TURN OFF AT MASONDO CROSSING WHICH BECOMES R9 PICKING UP AND DROPPING OFF EN ROUTE AND RETURN ALONG THE FORWARD ROUTE IN REVERSE.				
12.24	2207J52207J500047660 - NONDWENI TO VRYHEID FROM NONDWENI INTO ALONG P63-2,LEFT INTO R48(P59-4) AND PROCEED R34 AND PROCEED INTO AND ALONG EAST STREET,LEFT INTO CHURCH S'FORWARD ROUTE IN RESERVE.				



LGKZNG43-2023-JAN

		Province of KwaZulu-Natal		REGION: ALL		
1)	Application Numl	<b>Der</b> : APP0149388	2)	Gazette Number: LGKZNG43-2023-JAN		
3)	Applicant: N SIKH ID NO. 550305026 Association: NQL		4)	Applicant Address: PO BOX 436 NQUTHU 3135		
5)	Existing Licence ID NO. NOT APPL	Holder: NOT APPLICABLE ICABLE	6)	Existing Licence Holder Address: NOT APPLICABLE		
7)	Type of application	on: NEW OPERATING LICENCE	8)	Operating Licence Number: NOTAVAILABLE		
9)	Vehicle Type: MIN	IIBUS	10)	1 X 15 (SEATED) + 0 (STANDING)		
11)	Region: UMZINYA	ATHI				
12.1	2207GY2207BP100	047658 - NQUTHU TO DUNDEE				
		AXI RANK, INTO P36/2 INTO R68, LEFT INTO R33 INT THU ALONG THE FORWARD ROUTE IN REVERSE.	O VICTORIA ST	REET, RIGHT INTO SMITH STREET INTO DUNDEE TAXI RANK AND		
12.2	FROM NQUTHU TA	ARD ROUTE IN REVERSE.	GHT INTO P16/3	3 TO P32 KWABALOYI QHUDENI AND RETURN TO NQUTHU WITH		
12.3	FROM SIBONGILE	047665 - SIBONGILE TO NQUTU ALONG L1993 INTO R68 AND PROCEED INTO NQUT	HU TAXI RANK	AND RETURN.		
12.4		047666 - MABULULWANE TO NQUTU /ANE SUB TAXI RANK INTO AND ALONG D1297 INTO	R68 AND PRO	CEED TO NQUTHU TAXI RANK AND RETURN.		
12.5	2207GY2207GY00	047672 - ZICOLE TO NQUTU HA TRADING STORE INTO AND ALONG D1347,RIGHT		PROCEED TO NQUTHU TAXI RANK AND RETURN ALONG THE		
12.6			68 AND PROCE	EED TO NQUTHU TAXI RANK AND RETURN ALONG THE FORWARD		
12.7		047674 - SILUTSHANA TO NQUTU IA SUB RANK INTO AND ALONG R68 TO NQUTHU TA	XI RANK AND F	RETURN ALONG THE FORWARD ROUTE IN RESERVE		
12.8		047675 - HLATHI DAM TO NQUTU M SUB RANK INTO AND ALONG R68 TO NQUTHU TA	XI RANK AND R	EETURN ALONG THE FORWARD ROUTE IN RESERVE.		
12.9			TO R68 AND PR	OCEED TO NQUTHU TAXI RANK AND RETURN ALONG THE		
12.10			R68 AND PROC	EED TO NQUTHU TAXI RANK AND RETURN ALONG THE FORWARD		
12.11		050375 - MABULULWANE TO NQUTU /ANE SUB TAXI RANK INTO AND ALONG D1297 INTO	R68 AND PRO	CEED TO NQUTHU TAXI RANK AND RETURN.		
12.12		050409 - HLAZAKAZI TO NQUTHO SUB TAXI RANK INTO AND ALONG D1362, INTO R68	AND PROCEE	D TO NQUTHU TAXI RANK AND RETURN.		
12.13		050410 - MBOKODWENI TO NQUTU E TO NQUTHU INTO AND ALONG L1992, INTO R68 P	ROCEED TO NO	QUTHU TAXI RANK AND RETURN.		
12.14		050411 - GRACE SUB TO NQUTU B RANK INTO AND ALONG P53 TO NQUTHU TAXI RA	NK AND RETU	RN.		
12.15		050412 - GRACE SUB TO NZIMANDE B RANK, INTO AND ALONG P54, INTO R34, RIGHT IN	TO P251 AND P	ROCEED TO NZIMANDE MINE AND RETURN.		
12.16		050413 - GRACE SUB TO NZIMANDE B RANK, INTO AND ALONG P54, INTO R34, RIGHT IN	TO P251 AND P	ROCEED TO NZIMANDE MINE AND RETURN.		
12.17		050414 - GRACE SUB TO MONDLO B RANK TO MONDLO ALONG P411 AND RETURN.				
12.18	FROM GRACE SU	050415 - GRACE SUB TO DUNDEE B RANK TO DUNDEE, INTO AND ALONG P54, LEFT IN E DUNDEE TAXI RANK AND RETURN.	NTO AND ALON	G P34-2, INTO P33 INTO VICTORIA STREET, RIGHT INTO SMITH		
12.19			INTO AND ALO	NG P34-2, INTO KERK –CHURCH STREET, TO THE VRYHEID TAXI		
12.20	FROM GRACE SU	2207GY2207GY00050417 - GRACE SUB TO KINGSLEY FROM GRACE SUB RANK TO KINGSLEY, INTO AND ALONG P54 TO BLOODRIVER, LEFT INTO P34-2, INTO P33, LEFT INTO KINGSLEY, INTO AN APPROVED TAXI RANK AND RETURN.				
12.21		050418 - GRACE SUB TO UTRECHT B TAXI RANK, INTO AND ALONG P54, INTO R34 (P41)	), AND PROCEE	D TO UTRECHT, LEFT INTO UTRECHT TAXI RANK AND RETURN.		
12.22	FROM NQUTHU T	47659 - NQUTU TO NONDWENI AXI RANK TO NONDWENI TAXI RANK ALONG MAIN F DOWN PASSENGERS EN ROUTE.	ROAD (P36-2 AN	ID RETURN ALONG THE FORWARD ROUTE IN REVERSE.(PICKING		
12.23	FROM NQUTHU T	47669 - NQUTHU TO EMONDLO D EMONDLO TAXI RANK ALONG P54,TURN OFF AT N JRN ALONG THE FORWARD ROUTE IN REVERSE.	MASONDO CRO	SSING WHICH BECOMES R9 PICKING UP AND DROPPING OFF EN		
12.24	FROM NONDWEN	D INTO AND ALONG EAST STREET, LEFT INTO CHUI		IDLO - VRYHEID ROAD CROSSING WHICH IS R17, TURN LEFT INTO ND TURN LEFT INTO VRYHEID TAXI RANK AND RETURN ALONG		



LGKZNG43-2023-JAN

1)	Application Number: APP0149391	2)	Gazette Number: LGKZNG43-2023-JAN			
3)	Applicant: MBM ZULU ID NO. 7709035288082 Association: NQUTHU DISTRICT PIONEERS TAXI ASSOC.	4)	Applicant Address: P.O. BOX 436 NQUTHU			
5)	Existing Licence Holder: NOT APPLICABLE ID NO. NOT APPLICABLE	6)	3135 Existing Licence Holder Address: NOT APPLICABLE			
7)	Type of application: NEW OPERATING LICENCE	8)	Operating Licence Number: NOTAVAILABLE			
9)	Vehicle Type: MINIBUS	10)	1 X 15 (SEATED) + 0 (STANDING)			
11)	Region: UMZINYATHI					
12.1	2207GY2207BP10047658 - NQUTHU TO DUNDEE FROM NQUTHU TAXI RANK, INTO P36/2 INTO R68, LEFT INTO R33 INTO VICT RETURN TO NQUTHU ALONG THE FORWARD ROUTE IN REVERSE.	ORIA STI	REET, RIGHT INTO SMITH STREET INTO DUNDEE TAXI RANK AND			
12.2	2207GY2207GY0047664 - NQUTHU TO QHUDENI FROM NQUTHU TAXI RANK INTO AND ALONG R68 AND AND TURN RIGHT IN ALONG THE FOWARD ROUTE IN REVERSE.	ITO P16/3	B TO P32 KWABALOYI QHUDENI AND RETURN TO NQUTHU WITH			
12.3	2207GY2207GY00047665 - SIBONGILE TO NQUTU FROM SIBONGILE ALONG L1993 INTO R68 AND PROCEED INTO NQUTHU TA	XI RANK	AND RETURN.			
12.4	2207GY2207GY00047666 - MABULULWANE TO NQUTU FROM MABULULWANE SUB TAXI RANK INTO AND ALONG D1297 INTO R68 A	ND PROC	CEED TO NQUTHU TAXI RANK AND RETURN.			
12.5	2207GY2207GY00047672 - ZICOLE TO NQUTU FROM KWAMBATHA TRADING STORE INTO AND ALONG D1347,RIGHT INTO FORWARD ROUTE IN REVERSE.	P54 AND	PROCEED TO NQUTHU TAXI RANK AND RETURN ALONG THE			
12.6	2207GY2207GY00047673 - ST. AUGUSTINE TO NQUTU FROM AUGUSTINE'S SCHOOL INTO AND ALONG D1361,RIGHT INTO R68 AND ROUTE IN RESERVE.	D PROCE	ED TO NQUTHU TAXI RANK AND RETURN ALONG THE FORWARD			
12.7	2207GY2207GY00047674 - SILUTSHANA TO NQUTU FROM SILUTSHANA SUB RANK INTO AND ALONG R68 TO NQUTHU TAXI RAN	NK AND F	RETURN ALONG THE FORWARD ROUTE IN RESERVE			
12.8	2207GY2207GY00047675 - HLATHI DAM TO NQUTU FROM HLATHI DAM SUB RANK INTO AND ALONG R68 TO NQUTHU TAXI RAN	IK AND R	ETURN ALONG THE FORWARD ROUTE IN RESERVE.			
12.9	2207GY2207GY00047676 - ISANDLWANA TO NQUTHU FROM ISANDLWANA SUB RANK INTO AND ALONG P58,TURN LEFT INTO R68 FORWARD ROUTE IN REVERSE.	AND PR	OCEED TO NQUTHU TAXI RANK AND RETURN ALONG THE			
12.10	2207GY2207GY00047678 - NCEPHENI TO NQUTU FROM NCEPHENI SUB TAXI RANK INTO AND ALONG P58,TURN INTO R68 AN ROUTE IN RESERVE.	ID PROCE	EED TO NQUTHU TAXI RANK AND RETURN ALONG THE FORWARD			
12.11	2207GY2207GY00050375 - MABULULWANE TO NQUTU FROM MABULULWANE SUB TAXI RANK INTO AND ALONG D1297 INTO R68 A	ND PROC	CEED TO NQUTHU TAXI RANK AND RETURN.			
12.12	2207GY2207GY00050409 - HLAZAKAZI TO NQUTHO FROM HLAZAKAZI SUB TAXI RANK INTO AND ALONG D1362, INTO R68 AND I	PROCEE	D TO NQUTHU TAXI RANK AND RETURN.			
12.13	2207GY2207GY00050410 - MBOKODWENI TO NQUTU FROM MBOKODWE TO NQUTHU INTO AND ALONG L1992, INTO R68 PROCES	ED TO NO	QUTHU TAXI RANK AND RETURN.			
12.14	2207GY2207GY00050411 - GRACE SUB TO NQUTU FROM GRACE SUB RANK INTO AND ALONG P53 TO NQUTHU TAXI RANK AN	D RETUR	RN.			
12.15	2207GY2207GY00050412 - GRACE SUB TO NZIMANDE FROM GRACE SUB RANK, INTO AND ALONG P54, INTO R34, RIGHT INTO P25	51 AND PI	ROCEED TO NZIMANDE MINE AND RETURN.			
12.16	2207GY2207GY00050413 - GRACE SUB TO NZIMANDE FROM GRACE SUB RANK, INTO AND ALONG P54, INTO R34, RIGHT INTO P25	1 AND PI	ROCEED TO NZIMANDE MINE AND RETURN.			
12.17	2207GY2207GY00050414 - GRACE SUB TO MONDLO FROM GRACE SUB RANK TO MONDLO ALONG P411 AND RETURN.					
12.18	2207GY2207GY00050415 - GRACE SUB TO DUNDEE FROM GRACE SUB RANK TO DUNDEE, INTO AND ALONG P54, LEFT INTO AND ALONG P34-2, INTO P33 INTO VICTORIA STREET, RIGHT INTO SMITH STREET, INTO THE DUNDEE TAXI RANK AND RETURN.					
12.19	2207GY2207GY00050416 - GRACE SUB TO VRYHEID FROM GRACE SUB RANK TO VRYHEID, INTO AND ALONG P54, RIGHT INTO AND ALONG P34-2, INTO KERK -CHURCH STREET, TO THE VRYHEID TAXI RANK AND RETURN,					
12.20	2207GY2207GY00050417 - GRACE SUB TO KINGSLEY FROM GRACE SUB RANK TO KINGSLEY, INTO AND ALONG P54 TO BLOODRIVER, LEFT INTO P34-2, INTO P33, LEFT INTO KINGSLEY, INTO AN APPROVED TAXI RANK AND RETURN.					
12.21	2207GY2207GY00050418 - GRACE SUB TO UTRECHT FROM GRACE SUB TAXI RANK, INTO AND ALONG P54, INTO R34 (P41), AND	PROCEE	D TO UTRECHT, LEFT INTO UTRECHT TAXI RANK AND RETURN.			
12.22	2207GY2207J510047659 - NQUTU TO NONDWENI FROM NQUTHU TAXI RANK TO NONDWENI TAXI RANK ALONG MAIN ROAD ( UP AND SETTING DOWN PASSENGERS EN ROUTE.	2207GY2207J510047659 - NQUTU TO NONDWENI FROM NQUTHU TAXI RANK TO NONDWENI TAXI RANK ALONG MAIN ROAD (P36-2 AND RETURN ALONG THE FORWARD ROUTE IN REVERSE.(PICKING				
12.23	2207GY2207J510047669 - NQUTHU TO EMONDLO FROM NQUTHU TO EMONDLO TAXI RANK ALONG P54,TURN OFF AT MASON ROUTE AND RETURN ALONG THE FORWARD ROUTE IN REVERSE.	IDO CRO	SSING WHICH BECOMES R9 PICKING UP AND DROPPING OFF EN			



LGKZNG43-2023-JAN

**REGION: ALL** 

12.24

2207J52207J500047660 - NONDWENI TO VRYHEID
FROM NONDWENI INTO ALONG P63-2,LEFT INTO R48(P59-4) AND PROCEED TO MONDLO - VRYHEID ROAD CROSSING WHICH IS R17, TURN LEFT INTO
R34 AND PROCEED INTO AND ALONG EAST STREET,LEFT INTO CHURCH STREET AND TURN LEFT INTO VRYHEID TAXI RANK AND RETURN ALONG
FORWARD ROUTE IN RESERVE.



LGKZNG43-2023-JAN

1)	Application Number: APP0149394	2)	Gazette Number: LGKZNG43-2023-JAN		
3)	Applicant: SA KHUZWAYO ID NO. 3612165287086 Association: NQUTHU DISTRICT PIONEERS TAXI ASSOC.	4)	<b>Applicant Address:</b> P O BOX 436 NQUTHU		
5)	Existing Licence Holder: NOT APPLICABLE ID NO. NOT APPLICABLE	6)	3135  Existing Licence Holder Address: NOT APPLICABLE		
7)	Type of application: NEW OPERATING LICENCE	8)	Operating Licence Number: NOTAVAILABLE		
9)	Vehicle Type: MINIBUS	10)	1 X 15 (SEATED) + 0 (STANDING)		
11)	Region: UMZINYATHI	,			
12.1	2207GY2207BP10047658 - NQUTHU TO DUNDEE				
	FROM NQUTHU TAXI RANK, INTO P36/2 INTO R68, LEFT INTO R33 INTO VICT RETURN TO NQUTHU ALONG THE FORWARD ROUTE IN REVERSE.	ORIA ST	REET, RIGHT INTO SMITH STREET INTO DUNDEE TAXI RANK AND		
12.2	2207GY2207GY00047664 - NQUTU TO QHUDENI FROM NQUTHU TAXI RANK INTO AND ALONG R68 AND AND TURN RIGHT IN ALONG THE FOWARD ROUTE IN REVERSE.	NTO P16/	3 TO P32 KWABALOYI QHUDENI AND RETURN TO NQUTHU WITH		
12.3	2207GY2207GY00047665 - SIBONGILE TO NQUTU FROM SIBONGILE ALONG L1993 INTO R68 AND PROCEED INTO NQUTHU TA	XI RANK	AND RETURN.		
12.4	2207GY2207GY00047666 - MABULULWANE TO NQUTU FROM MABULULWANE SUB TAXI RANK INTO AND ALONG D1297 INTO R68 A	ND PRO	CEED TO NQUTHU TAXI RANK AND RETURN.		
12.5	2207GY2207GY00047672 - ZICOLE TO NQUTU FROM KWAMBATHA TRADING STORE INTO AND ALONG D1347,RIGHT INTO FORWARD ROUTE IN REVERSE.	P54 AND	PROCEED TO NQUTHU TAXI RANK AND RETURN ALONG THE		
12.6	2207GY2207GY00047673 - ST. AUGUSTINE TO NQUTU FROM AUGUSTINE'S SCHOOL INTO AND ALONG D1361,RIGHT INTO R68 ANI ROUTE IN RESERVE.	D PROCE	EED TO NQUTHU TAXI RANK AND RETURN ALONG THE FORWARD		
12.7	2207GY2207GY00047674 - SILUTSHANA TO NQUTU FROM SILUTSHANA SUB RANK INTO AND ALONG R68 TO NQUTHU TAXI RAN	NK AND F	RETURN ALONG THE FORWARD ROUTE IN RESERVE		
12.8	2207GY2207GY00047675 - HLATHI DAM TO NQUTU FROM HLATHI DAM SUB RANK INTO AND ALONG R68 TO NQUTHU TAXI RAN				
12.9	2207GY2207GY00047676 - ISANDLWANA TO NQUTHU FROM ISANDLWANA SUB RANK INTO AND ALONG P58,TURN LEFT INTO R68 FORWARD ROUTE IN REVERSE.	3 AND PF	OCEED TO NQUTHU TAXI RANK AND RETURN ALONG THE		
12.10	2207GY2207GY00047678 - NCEPHENI TO NQUTU FROM NCEPHENI SUB TAXI RANK INTO AND ALONG P58,TURN INTO R68 AN ROUTE IN RESERVE.	ID PROC	EED TO NQUTHU TAXI RANK AND RETURN ALONG THE FORWARD		
12.11	2207GY2207GY00050375 - MABULULWANE TO NQUTU FROM MABULULWANE SUB TAXI RANK INTO AND ALONG D1297 INTO R68 A	ND PRO	CEED TO NQUTHU TAXI RANK AND RETURN.		
12.12	2207GY2207GY00050409 - HLAZAKAZI TO NQUTHO FROM HLAZAKAZI SUB TAXI RANK INTO AND ALONG D1362, INTO R68 AND I	PROCEE	D TO NQUTHU TAXI RANK AND RETURN.		
12.13	2207GY2207GY00050410 - MBOKODWENI TO NQUTU FROM MBOKODWE TO NQUTHU INTO AND ALONG L1992, INTO R68 PROCES	ED TO N	QUTHU TAXI RANK AND RETURN.		
12.14	2207GY2207GY00050411 - GRACE SUB TO NQUTU FROM GRACE SUB RANK INTO AND ALONG P53 TO NQUTHU TAXI RANK AN	D RETU	RN.		
12.15	2207GY2207GY00050412 - GRACE SUB TO NZIMANDE FROM GRACE SUB RANK, INTO AND ALONG P54, INTO R34, RIGHT INTO P25	51 AND P	ROCEED TO NZIMANDE MINE AND RETURN.		
12.16	2207GY2207GY00050413 - GRACE SUB TO NZIMANDE FROM GRACE SUB RANK, INTO AND ALONG P54, INTO R34, RIGHT INTO P25	51 AND P	ROCEED TO NZIMANDE MINE AND RETURN.		
12.17	2207GY2207GY00050414 - GRACE SUB TO MONDLO FROM GRACE SUB RANK TO MONDLO ALONG P411 AND RETURN.				
12.18	2207GY2207GY00050415 - GRACE SUB TO DUNDEE FROM GRACE SUB RANK TO DUNDEE, INTO AND ALONG P54, LEFT INTO AN STREET, INTO THE DUNDEE TAXI RANK AND RETURN.	ND ALON	G P34-2, INTO P33 INTO VICTORIA STREET, RIGHT INTO SMITH		
12.19	2207GY2207GY00050416 - GRACE SUB TO VRYHEID FROM GRACE SUB RANK TO VRYHEID, INTO AND ALONG P54, RIGHT INTO A RANK AND RETURN,	AND ALC	ING P34-2, INTO KERK -CHURCH STREET, TO THE VRYHEID TAXI		
12.20	2207GY2207GY00050417 - GRACE SUB TO KINGSLEY FROM GRACE SUB RANK TO KINGSLEY, INTO AND ALONG P54 TO BLOODRIVER, LEFT INTO P34-2, INTO P33, LEFT INTO KINGSLEY, INTO AN APPROVED TAXI RANK AND RETURN.				
12.21	2207GY2207GY00050418 - GRACE SUB TO UTRECHT FROM GRACE SUB TAXI RANK, INTO AND ALONG P54, INTO R34 (P41), AND	PROCEE	ED TO UTRECHT, LEFT INTO UTRECHT TAXI RANK AND RETURN.		
12.22	2207GY2207J510047659 - NQUTU TO NONDWENI FROM NQUTHU TAXI RANK TO NONDWENI TAXI RANK ALONG MAIN ROAD ( UP AND SETTING DOWN PASSENGERS EN ROUTE.	P36-2 AN	ID RETURN ALONG THE FORWARD ROUTE IN REVERSE.(PICKING		
12.23	2207GY2207J510047669 - NQUTHU TO EMONDLO FROM NQUTHU TO EMONDLO TAXI RANK ALONG P54,TURN OFF AT MASON ROUTE AND RETURN ALONG THE FORWARD ROUTE IN REVERSE.	IDO CRC	SSING WHICH BECOMES R9 PICKING UP AND DROPPING OFF EN		
12.24	2207J52207J500047660 - NONDWENI TO VRYHEID FROM NONDWENI INTO ALONG P63-2,LEFT INTO R48(P59-4) AND PROCEED R34 AND PROCEED INTO AND ALONG EAST STREET,LEFT INTO CHURCH S'FORWARD ROUTE IN RESERVE.				



LGKZNG43-2023-JAN

1)	Application Number: APP0149396	2)	Gazette Number: LGKZNG43-2023-JAN		
3)	Applicant: LK XULU ID NO. 6503255536085 Association: NQUTHU DISTRICT PIONEERS TAXI ASSOC.	4)	Applicant Address: P.O BOX 436 NQUTHU		
5)	Existing Licence Holder: NOT APPLICABLE ID NO. NOT APPLICABLE	6)	3135 Existing Licence Holder Address: NOT APPLICABLE		
7)	Type of application: NEW OPERATING LICENCE	8)	Operating Licence Number: NOTAVAILABLE		
9)	Vehicle Type: MINIBUS	10)	1 X 15 (SEATED) + 0 (STANDING)		
11)	Region: UMZINYATHI				
12.1	2207GY2207BP10047658 - NQUTHU TO DUNDEE				
	FROM NQUTHU TAXI RANK, INTO P36/2 INTO R68, LEFT INTO R33 INTO V RETURN TO NQUTHU ALONG THE FORWARD ROUTE IN REVERSE.	ICTORIA ST	REET, RIGHT INTO SMITH STREET INTO DUNDEE TAXI RANK AND		
12.2	2207GY2207GY00047664 - NQUTU TO QHUDENI FROM NQUTHU TAXI RANK INTO AND ALONG R68 AND AND TURN RIGH ALONG THE FOWARD ROUTE IN REVERSE.	T INTO P16/	3 TO P32 KWABALOYI QHUDENI AND RETURN TO NQUTHU WITH		
12.3	2207GY2207GY00047665 - SIBONGILE TO NQUTU FROM SIBONGILE ALONG L1993 INTO R68 AND PROCEED INTO NQUTHU	J TAXI RANK	AND RETURN.		
12.4	2207GY2207GY00047666 - MABULULWANE TO NQUTU FROM MABULULWANE SUB TAXI RANK INTO AND ALONG D1297 INTO R6	88 AND PRO	CEED TO NQUTHU TAXI RANK AND RETURN.		
12.5	2207GY2207GY00047672 - ZICOLE TO NQUTU FROM KWAMBATHA TRADING STORE INTO AND ALONG D1347,RIGHT IN FORWARD ROUTE IN REVERSE.	TO P54 AND	PROCEED TO NQUTHU TAXI RANK AND RETURN ALONG THE		
12.6	2207GY2207GY00047673 - ST. AUGUSTINE TO NQUTU FROM AUGUSTINE'S SCHOOL INTO AND ALONG D1361,RIGHT INTO R68 ROUTE IN RESERVE.	AND PROCE	EED TO NQUTHU TAXI RANK AND RETURN ALONG THE FORWARI		
12.7	2207GY2207GY00047674 - SILUTSHANA TO NQUTU FROM SILUTSHANA SUB RANK INTO AND ALONG R68 TO NQUTHU TAXI	RANK AND F	RETURN ALONG THE FORWARD ROUTE IN RESERVE		
12.8	2207GY2207GY00047675 - HLATHI DAM TO NQUTU FROM HLATHI DAM SUB RANK INTO AND ALONG R68 TO NQUTHU TAXI R	RANK AND F	RETURN ALONG THE FORWARD ROUTE IN RESERVE.		
12.9	2207GY2207GY00047676 - ISANDLWANA TO NQUTHU FROM ISANDLWANA SUB RANK INTO AND ALONG P58,TURN LEFT INTO FORWARD ROUTE IN REVERSE.	R68 AND PF	ROCEED TO NQUTHU TAXI RANK AND RETURN ALONG THE		
12.10	2207GY2207GY00047678 - NCEPHENI TO NQUTU FROM NCEPHENI SUB TAXI RANK INTO AND ALONG P58,TURN INTO R68 ROUTE IN RESERVE.	AND PROC	EED TO NQUTHU TAXI RANK AND RETURN ALONG THE FORWAR		
12.11	2207GY2207GY00050375 - MABULULWANE TO NQUTU FROM MABULULWANE SUB TAXI RANK INTO AND ALONG D1297 INTO RE	88 AND PRO	CEED TO NQUTHU TAXI RANK AND RETURN.		
12.12	2207GY2207GY00050409 - HLAZAKAZI TO NQUTHO FROM HLAZAKAZI SUB TAXI RANK INTO AND ALONG D1362, INTO R68 AN	ND PROCEE	D TO NQUTHU TAXI RANK AND RETURN.		
12.13	2207GY2207GY00050410 - MBOKODWENI TO NQUTU FROM MBOKODWE TO NQUTHU INTO AND ALONG L1992, INTO R68 PRO	CEED TO N	QUTHU TAXI RANK AND RETURN.		
12.14	2207GY2207GY00050411 - GRACE SUB TO NQUTU FROM GRACE SUB RANK INTO AND ALONG P53 TO NQUTHU TAXI RANK	AND RETU	RN.		
12.15	2207GY2207GY00050412 - GRACE SUB TO NZIMANDE FROM GRACE SUB RANK, INTO AND ALONG P54, INTO R34, RIGHT INTO	P251 AND P	PROCEED TO NZIMANDE MINE AND RETURN.		
12.16	2207GY2207GY00050413 - GRACE SUB TO NZIMANDE FROM GRACE SUB RANK, INTO AND ALONG P54, INTO R34, RIGHT INTO	P251 AND P	PROCEED TO NZIMANDE MINE AND RETURN.		
12.17	2207GY2207GY00050414 - GRACE SUB TO MONDLO FROM GRACE SUB RANK TO MONDLO ALONG P411 AND RETURN.				
12.18	2207GY2207GY00050415 - GRACE SUB TO DUNDEE FROM GRACE SUB RANK TO DUNDEE, INTO AND ALONG P54, LEFT INTO STREET, INTO THE DUNDEE TAXI RANK AND RETURN.	AND ALON	G P34-2, INTO P33 INTO VICTORIA STREET, RIGHT INTO SMITH		
12.19	2207GY2207GY00050416 - GRACE SUB TO VRYHEID FROM GRACE SUB RANK TO VRYHEID, INTO AND ALONG P54, RIGHT INT RANK AND RETURN,	TO AND ALC	ONG P34-2, INTO KERK -CHURCH STREET, TO THE VRYHEID TAX		
12.20	2207GY2207GY00050417 - GRACE SUB TO KINGSLEY FROM GRACE SUB RANK TO KINGSLEY, INTO AND ALONG P54 TO BLOO APPROVED TAXI RANK AND RETURN.	DRIVER, LE	FT INTO P34-2, INTO P33, LEFT INTO KINGSLEY, INTO AN		
12.21	2207GY2207GY00050418 - GRACE SUB TO UTRECHT FROM GRACE SUB TAXI RANK, INTO AND ALONG P54, INTO R34 (P41), AI	ND PROCEE	ED TO UTRECHT, LEFT INTO UTRECHT TAXI RANK AND RETURN.		
12.22	2207GY2207J510047659 - NQUTU TO NONDWENI FROM NQUTHU TAXI RANK TO NONDWENI TAXI RANK ALONG MAIN ROA UP AND SETTING DOWN PASSENGERS EN ROUTE.	AD (P36-2 AN	ID RETURN ALONG THE FORWARD ROUTE IN REVERSE.(PICKING		
12.23	2207GY2207J510047669 - NQUTHU TO EMONDLO FROM NQUTHU TO EMONDLO TAXI RANK ALONG P54, TURN OFF AT MASONDO CROSSING WHICH BECOMES R9 PICKING UP AND DROPPING OFF EN ROUTE AND RETURN ALONG THE FORWARD ROUTE IN REVERSE.				
12.24	2207J52207J500047660 - NONDWENI TO VRYHEID FROM NONDWENI INTO ALONG P63-2,LEFT INTO R48(P59-4) AND PROCE R34 AND PROCEED INTO AND ALONG EAST STREET,LEFT INTO CHURCH FORWARD ROUTE IN RESERVE.				



LGKZNG43-2023-JAN

1)	Application Number: APP0149398	2)	Gazette Number: LGKZNG43-2023-JAN	
3)	Applicant: V DLAME ID NO. 6404025617083 Association: NQUTHU DISTRICT PIONEERS TAXI ASSOC.	4)	Applicant Address: P.O. BOX 436 NQUTHU	
5)	Existing Licence Holder: NOT APPLICABLE ID NO. NOT APPLICABLE	6)	3135 Existing Licence Holder Address: NOT APPLICABLE	
7)	Type of application: NEW OPERATING LICENCE	8)	Operating Licence Number: NOTAVAILABLE	
9)	Vehicle Type: MINIBUS	10)	1 X 15 (SEATED) + 0 (STANDING)	
11)	Region: UMZINYATHI			
12.1	2207GY2207BP10047658 - NQUTHU TO DUNDEE FROM NQUTHU TAXI RANK, INTO P36/2 INTO R68, LEFT INTO R33 INTO VICT RETURN TO NQUTHU ALONG THE FORWARD ROUTE IN REVERSE.	ORIA ST	REET, RIGHT INTO SMITH STREET INTO DUNDEE TAXI RANK AND	
12.2	2207GY2207GY00047664 - NQUTU TO QHUDENI FROM NQUTHU TAXI RANK INTO AND ALONG R68 AND AND TURN RIGHT IN ALONG THE FOWARD ROUTE IN REVERSE.	TO P16/	3 TO P32 KWABALOYI QHUDENI AND RETURN TO NQUTHU WITH	
12.3	2207GY2207GY00047665 - SIBONGILE TO NQUTU FROM SIBONGILE ALONG L1993 INTO R68 AND PROCEED INTO NQUTHU TA	XI RANK	AND RETURN.	
12.4	2207GY2207GY00047666 - MABULULWANE TO NQUTU FROM MABULULWANE SUB TAXI RANK INTO AND ALONG D1297 INTO R68 AI	ND PRO	CEED TO NQUTHU TAXI RANK AND RETURN.	
12.5	2207GY2207GY00047672 - ZICOLE TO NQUTU FROM KWAMBATHA TRADING STORE INTO AND ALONG D1347,RIGHT INTO FORWARD ROUTE IN REVERSE.	P54 AND	PROCEED TO NQUTHU TAXI RANK AND RETURN ALONG THE	
12.6	2207GY2207GY00047673 - ST. AUGUSTINE TO NQUTU FROM AUGUSTINE'S SCHOOL INTO AND ALONG D1361,RIGHT INTO R68 AND ROUTE IN RESERVE.	) PROCE	EED TO NQUTHU TAXI RANK AND RETURN ALONG THE FORWARD	
12.7	2207GY2207GY00047674 - SILUTSHANA TO NQUTU FROM SILUTSHANA SUB RANK INTO AND ALONG R68 TO NQUTHU TAXI RAN	IK AND F	RETURN ALONG THE FORWARD ROUTE IN RESERVE	
12.8	2207GY2207GY00047675 - HLATHI DAM TO NQUTU FROM HLATHI DAM SUB RANK INTO AND ALONG R68 TO NQUTHU TAXI RAN	K AND R	EETURN ALONG THE FORWARD ROUTE IN RESERVE.	
12.9	2207GY2207GY00047676 - ISANDLWANA TO NQUTHU FROM ISANDLWANA SUB RANK INTO AND ALONG P58,TURN LEFT INTO R68 FORWARD ROUTE IN REVERSE.	AND PR	OCEED TO NQUTHU TAXI RANK AND RETURN ALONG THE	
12.10	2207GY2207GY00047678 - NCEPHENI TO NQUTU FROM NCEPHENI SUB TAXI RANK INTO AND ALONG P58,TURN INTO R68 AN ROUTE IN RESERVE.	D PROC	EED TO NQUTHU TAXI RANK AND RETURN ALONG THE FORWARD	
12.11	2207GY2207GY00050375 - MABULULWANE TO NQUTU FROM MABULULWANE SUB TAXI RANK INTO AND ALONG D1297 INTO R68 AI	ND PRO	CEED TO NQUTHU TAXI RANK AND RETURN.	
12.12	2207GY2207GY00050409 - HLAZAKAZI TO NQUTHO FROM HLAZAKAZI SUB TAXI RANK INTO AND ALONG D1362, INTO R68 AND F	PROCEE	D TO NQUTHU TAXI RANK AND RETURN.	
12.13	2207GY2207GY00050410 - MBOKODWENI TO NQUTU FROM MBOKODWE TO NQUTHU INTO AND ALONG L1992, INTO R68 PROCEE	D TO NO	QUTHU TAXI RANK AND RETURN.	
12.14	2207GY2207GY00050411 - GRACE SUB TO NQUTU FROM GRACE SUB RANK INTO AND ALONG P53 TO NQUTHU TAXI RANK ANI	O RETUI	RN.	
12.15	2207GY2207GY00050412 - GRACE SUB TO NZIMANDE FROM GRACE SUB RANK, INTO AND ALONG P54, INTO R34, RIGHT INTO P25	1 AND P	ROCEED TO NZIMANDE MINE AND RETURN.	
12.16	2207GY2207GY00050413 - GRACE SUB TO NZIMANDE FROM GRACE SUB RANK, INTO AND ALONG P54, INTO R34, RIGHT INTO P25	1 AND P	ROCEED TO NZIMANDE MINE AND RETURN.	
12.17	2207GY2207GY00050414 - GRACE SUB TO MONDLO FROM GRACE SUB RANK TO MONDLO ALONG P411 AND RETURN.			
12.18	2207GY2207GY00050415 - GRACE SUB TO DUNDEE FROM GRACE SUB RANK TO DUNDEE, INTO AND ALONG P54, LEFT INTO AN STREET, INTO THE DUNDEE TAXI RANK AND RETURN.	D ALON	G P34-2, INTO P33 INTO VICTORIA STREET, RIGHT INTO SMITH	
12.19	2207GY2207GY00050416 - GRACE SUB TO VRYHEID FROM GRACE SUB RANK TO VRYHEID, INTO AND ALONG P54, RIGHT INTO A RANK AND RETURN,	AND ALO	NG P34-2, INTO KERK -CHURCH STREET, TO THE VRYHEID TAXI	
12.20	2207GY2207GY00050417 - GRACE SUB TO KINGSLEY FROM GRACE SUB RANK TO KINGSLEY, INTO AND ALONG P54 TO BLOODRIVER, LEFT INTO P34-2, INTO P33, LEFT INTO KINGSLEY, INTO AN APPROVED TAXI RANK AND RETURN.			
12.21	2207GY2207GY00050418 - GRACE SUB TO UTRECHT FROM GRACE SUB TAXI RANK, INTO AND ALONG P54, INTO R34 (P41), AND I	PROCEE	D TO UTRECHT, LEFT INTO UTRECHT TAXI RANK AND RETURN.	
12.22	2207GY2207J510047659 - NQUTU TO NONDWENI FROM NQUTHU TAXI RANK TO NONDWENI TAXI RANK ALONG MAIN ROAD (F UP AND SETTING DOWN PASSENGERS EN ROUTE.	236-2 AN	ID RETURN ALONG THE FORWARD ROUTE IN REVERSE.(PICKING	
12.23	2207GY2207J510047669 - NQUTHU TO EMONDLO FROM NQUTHU TO EMONDLO TAXI RANK ALONG P54,TURN OFF AT MASON ROUTE AND RETURN ALONG THE FORWARD ROUTE IN REVERSE.	DO CRO	SSING WHICH BECOMES R9 PICKING UP AND DROPPING OFF EN	
12.24	2207J52207J500047660 - NONDWENI TO VRYHEID FROM NONDWENI INTO ALONG P63-2,LEFT INTO R48(P59-4) AND PROCEED R34 AND PROCEED INTO AND ALONG EAST STREET,LEFT INTO CHURCH ST FORWARD ROUTE IN RESERVE.			
	-			



LGKZNG43-2023-JAN

	Province of KwaZulu-Natal		REGION: ALL	
1)	Application Number: APP0149400	2)	Gazette Number: LGKZNG43-2023-JAN	
3)	Applicant: MW GABELA ID NO. 5304045939080 Association: POMEROY TAXI ASSOCIATION	4)	Applicant Address: P.O BOX 2011 POMEROY KWAZULU-NATAL	
5)	Existing Licence Holder: NOT APPLICABLE ID NO. NOT APPLICABLE	6)	3020 Existing Licence Holder Address: NOT APPLICABLE	
7)	Type of application: NEW OPERATING LICENCE	8)	Operating Licence Number: NOTAVAILABLE	
9)	Vehicle Type: MINIBUS	10)	1 X 15 (SEATED) + 0 (STANDING)	
11)	Region: UMZINYATHI	,		
12.1	2001BC11008Z10053076 - APPROVED ROUTES POMEROY TAXI ASSOC ALTERNATIVE 1 FROM: POMEROY TAXI RANK (SHEPSTONE STREET; TO WILSON STREET, DUNDEE, FROM WILSON ST TURN LEFT INTO VI LANDMAN STREET (R68), FROM KARL LANDMAN STREET FOLLOW RHATTINGSPRUIT FOLLOW R621 TO DANNHAUSER, FROM DANNHAUSER, FROM NEWCASTLE TURN LEFT ONTO R34 (MEMEL), FOLLOW R34 TO R103 TO VILLERS, FROM VILLERS TURN RIGHT ONTO N3, FOLLOW N M2, FROM M2 OFF- RAMP ONTO SIEMERT ROAD (M31), FROM SIMERI ANDERSON STREET, FROM ANDERSON STREET TO NUGGET STREE COMMISSIONER STREET, TURN RIGHT INTO RISSIK STREET (M9), FROSTREET TURN LEFT INTO WANDERERS, FROM WANDERERS TURN LIRETURN, POMEROY TO JOHANNESBURG. ALTERNATIVE 2 FROM POMEROY TAXI RANK (SHEPSTONE STREET) TO WILSON STREET, DUNDEE, FROM WILSON STREET TURN LEFT IN LANDMAN STREET (R68), FROM KARL LANDMAN STREET FOLLOW R621 TO DANNHAUSER, FROM DANNHAUS BYPASS, FROM NEWCASTLE BYPASS FOLLOW N11 TO VOLKSRUS (L STREET, FROM SWCASTLE BYPASS FOLLOW N11 TO VOLKSRUS (L STREET, FROM BOYHAS STREET TURN LESTREET, FROM BOTHA STREET TURN LE STREET, FROM ROG STREET TURN BOTHA STREET TURN LE STREET, FROM ROG STREET EXTSTANDERTON ON R23 FOLLOW.	) TURN RIGHT II CTORIA STREE 68, FROM R68 1 IER FOLLOW R6 10 TO HEIDELBL 17 ROAD (M31) F. 17, FROM NUGG DM RISSIK STR EFT INTO NOOF  TURN RIGHT II ITO VICTORIA S 88, FROM R68 T ER FOLLOW R6 AINGSNEK STR ETHEET (R543) FT INTO LOMBA	NTO R33 POMEROY FOLLOW R33 TO HELPMEKAAR, FOLLOW R33 TI (168), FROM VICTORIA STREET TURN RIGHT INTO KARL TURN RIGHT INTO RE21, FOLLOW R621 TO HATTINGSPRUIT, FROM R21 TO N11 TURN RIGHT ONTO N11 FOLLOW N11 TO NEWCASTLE, DW R34 TO COMELIA (R103), FOLLOW R34 TO COMELIA (R103), FOLLOW R34 TO COMELIA (R103), FOLLOW R35, FOLLOW R34 TO COMELIA (R103), FOLLOW R35, FOLLOW R35 TO DET STREET TURN LEFT INTO COMMISSIONER STREET (R24), FROM EET STREET TURN LEFT INTO DEVILLERS STREET, FROM DEVILLERS RD STREET JOHANNESBURG RAILWAY STATION TAXI RANK.  STO R33 POMEROY, FOLLOW R33 TO HELPMEKAAR, FOLLOW R33 STREET (R68), FROM VICTORIA STREET TURN RIGHT INTO KARL URN RIGHT INTO R621 FOLLOW R621 TO HATTINGSPRUIT, FROM R21 TO NTI TURN RIGHT INTO KARL URN RIGHT INTO R621 FOLLOW R621 TO HATTINGSPRUIT, FROM R21 TO NTI TURN RIGHT STROM RESTORM STREET TURN LEFT INTO JOUBERT FROM DAN PIENAAR STREET TURN LEFT INTO DOUBERT FROM DAN PIENAAR STREET TURN RIGHT ONTO R23 FOLLOW R23 AND STREET, FROM LOMBAARD STREET TURN LEFT INTO KROG	
12.2	STREET, FROM KROS STREET EATT STANDERTON ON H23 FOLLOW F HEILDELBURG, AT HEILDELBURG TURN RIGHT ONTO N3 JOHANNESS OFF RAMP ONTO SIEMERT ROAD (M31), FROM SIEMERT ROAD (M31) 2001BC2001BC00053078 - POMEROY TO TUGELA FERRY.	BURG, FOLLOW	N3 TO JOHANNESBURG, FROM N3 TURN LEFT ONTO M2, FROM M2	
	FROM POMEROY TAXI (SHEPSTONE STREET) TURN LEFT ONTO R33	FOLLOW R33 T	O TUGELA FERRY TAXI RANK OFF- LOAD & LOAD AND RETURN	
12.3	2001BC2001BC00053098 - FROM POMEROY TAXI ASSOCIATION TO POPASSENGERS EN ROUTES.	DINT WITHIN PR	ROVINCE OF KZN ONLY. NO PICKING UP OR SETTING DOWN OF	
12.4	2001BC2001BC00053099 - FROM POMEROY TAXI ASSOCIATION TO POPASSENGERS EN ROUTES.	DINT WITHIN PR	ROVINCE OF KZN ONLY.NO PICKING UP OR SETTING DOWN OF	
12.5	2001BC2207BP10053084 - POMEROY TO DUNDEE FROM POMEROY TAXI RANK (SHEPSTONE STREET) TURN LEFT ONTO DUNDEE, FROM WILSON STREET (R68) TURN RIGHT INTO VICTORIA S LOCAL AND LOAD AND RETURN.			
12.6	KZNNRCBC601NS115122 - FROM POMEROY TAXI RANK (SHEPSTONE LOAD AND LOAD, ENTANYEZULU OFF LOAD AND LOAD, STRAIGHT TO RIGHT TO KWALIDIMBI OFF LOAD AND LOAD AND RETURN USING TH	O MACHIĴANE P	ROAD OFF LOAD AND LOAD, MKHAMU OFF LOAD AND LOAD, TURN	
12.7	KZNNRCBC601NS115153 - FROM POMEROY TAXI RANK TURN RIGHT PASS MOZANE OFF LOAD AND LOAD, KWAMAYITHANQAZE OFF LOAD DOUGLUS OFF LOAD AND LOAD, STRAIGHT TO ELENGE OFF LOAD A	O AND LOAD, FO	DLLOW HELPMEKAAR ROAD (P32) AND TURN LEFT P361 PASS	
12.8	KZNNRCBC601NS115184 - POMEROY TO EMTHALENI FROM POMEROY TAXI RANK TURN LEFT INTO R33, FOLLOW R33 AND D2287 TO STARS OFF LOAD AND LOAD, PASS EMTHALENI OFF LOAD			
12.9	KZNNRCBC601NS115215 - FROM POMEROY TAXI RANK TURN LEFT IN PICK AND DROP, FOLLOW P281 PASS KWASHANGASE PICK AND DRC KWAMNYOVU PICK AND DROP, PASS EZWENI, PASS KWANOGEJANE DROP AND RETURN USING THE SAME ROUTE.	P, FOLLOW P2	81 PASS GUNJANE OFF LOAD AND LOAD, FOLLOW P281 PASS	
12.10	KZNNRCBC601NS115246 - POMEROY TO EMZENI FROM POMEROY TAXI RANK (SHEPSTONE STREET) TURN LEFT INTO LOAD, FOLLOW P281 TO KWASHANGASE PICK AND DROP, FOLLOW F AND RETURN USING THE SAME ROUTE.			
12.11	KZNNRCBC601NS115277 - FROM POMEROY TAXI RANK (SHEPSTONE PASS GWAMANDA PICK AND DROP, PASS MAKHANKANE PICK AND D D1273 FOLLOW D1273 PASS EMBONGOLWENI PICK AND DROP, PASS KWATHISINI PICK AND DROP, PASS KWATHISINI UP TO KWANOCOM	ROP, PASS MQ S ESKHALENI PI	AWENI PICK AND DROP, PASS CHWAKA THEN TURN LEFT INTO CK AND DROP PASS ESDAKENI PICK AND DROP, PASS	
12.12	KZNNRCBC601NS115308 - FROM POMEROY TAXI RANK (SHEPSTONE STREET) TURN LEFT INTO R33 FOLLOW R33 UP TO ROAD FOUR PICK AND DROP GWAMANDA PICK AND DROP, PASS MAKHANKANE PICK AND DROP, PASS MOAWENI PICK AND DROP, PASS CHWAKA THEN TURN LEFT INTO D1273 FOLLOW D1273 PASS EMBONGOLWENI PICK AND DROP, PASS ESKHALENI THAN TURN RIGHT TO KWAGXOBANYAWO PICK AND DROP AND RETURN USING THE SAME ROUTE.			
12.13	KZPRERC2802371 - POMEROY TO EMAHLABA FROM POMEROY TAXI RANK (SHEPSTONE STREET) TURN LEFT INTO GWAMANDA PICK AND DROP PASS MAKHANKANE THEN TURN LEFT EMAHLABA PICK AND DROP AND RETURN BACK USING THE SAME RO	P365 PASS NTII		



LGKZNG43-2023-JAN **REGION: ALL** 

12.14

KZPRERC2802420 - POMEROY TO OTHAME
FROM POMEROY TAXI RANK (SHEPSTONE STREE) TURN LEFT INTO R33 FOLLOW R33 TO ROAD FOUR PICK AND DROP, FOLLOW GWAMANDA PICK
AND DROP, PASS MAKHANKANE PICK AND DROP, PASS MQAWENI PICK AND DROP, PASS CHWAKA THEN TURN LEFT INTO D1273 FOLLOW D1273
PASS EMBONGOLWENI PASS ESIKHALENI PICK AND DROP FOLLOW D1273 THEN TURN RIGHT KWADUMA PICK AND DROP PASS OSIZWENI PICK AND
DROP PASS EMAWELE PICK AND DROP UP TO OTHAME PICK AND DROP AND RETURN BACK USING THE SAME ROUTE.

12.15

KZPRERC2802469 - POMEROY TO GREYTOWN
FROM GREYTOWN TAXI RANK (SHEPSTONE STREET) TURN LEFT INTO R33 FOLLOW R33 PASS TUGELA FERRY PASS KOPI, PASS KEATES DRIFT,
PASS NGOME AND DROP OFF, FOLLOW R33 THEN TURN RIGHT INTO R74, FOLLOW R74 AND TURN LEFT INTO BELL STREET AND TURN LEFT INTO
SARGEANT STREET UP TO GREYTOWN TAXI RANK DROP OFF AND PICK UP AND RETURN USING THE SAME ROUTE.



LGKZNG43-2023-JAN

**REGION: ALL** 

Application Number: APP0149401 Gazette Number: LGKZNG43-2023-JAN 2) 3) Applicant: MW GABELA 4) Applicant Address: ID NO. 5304045939080 Association: POMEROY TAXI ASSOCIATION **POMEROY KWAZULU-NATAL Existing Licence Holder:** NOT APPLICABLE **ID NO.** NOT APPLICABLE **Existing Licence Holder Address:** 5) 6) NOT APPLICABLE Type of application: NEW OPERATING LICENCE **Operating Licence Number: NOTAVAILABLE** 7) 8) Vehicle Type: MINIBUS 1 X 15 (SEATED) + 0 (STANDING) 9) 10) Region: UMZINYATHI 11) 2001BC11008Z10053076 - APPROVED ROUTES POMEROY TAXI ASSOCIATION POMEROY TO JOHANNESBURG:
ALTERNATIVE 1 FROM: POMEROY TAXI RANK (SHEPSTONE STREET) TURN RIGHT INTO R33 POMEROY FOLLOW R33 TO HELPMEKAAR, FOLLOW R33
TO WILSON STREET, DUNDEE, FROM WILSON ST TURN LEFT INTO VICTORIA STREET (R68), FROM VICTORIA STREET TURN RIGHT INTO KARL
LANDMAN STREET (R68), FROM KARL LANDMAN STREET FOLLOW R68, FROM R68 TURN RIGHT INTO R621, FOLLOW R621 TO HATTINGSPRUIT, FROM
HATTINGSPRUIT FOLLOW R621 TO DANNHAUSER, FROM DANNHAUSER FOLLOW R621 TO N11 TURN RIGHT ONTO N11 FOLLOW N11 TO NEWCASTLE,
FROM NEWCASTLE TURN LEFT ONTO R34 (MEMEL), FOLLOW R34 TO MEMEL, FOLLOW R34 TO VREDE, FOLLOW R34 TO COMELIA (R103), FOLLOW
R103 TO VILLERS, FROM VILLERS TURN RIGHT ONTO N3, FOLLOW N3 TO HEIDELBURG, FOLLOW N3 TO JOHANNESBURG, FROM N3 TURN LEFT ONTO
M2, FROM M2 OFF- RAMP ONTO SIEMERT ROAD (M31), FROM SIMERT ROAD (M31) FOLLOW INTO END STREET, FROM END STREET OF RAMP ONTO
ANDERSON STREET, FROM ANDERSON STREET TO NUGGET STREET, FROM NUGGET STREET TURN LEFT INTO COMMISSIONER STREET, FROM DEVILLERS
STREET TURN LEFT INTO WANDERERS, FROM WANDERERS TURN LEFT INTO NOORD STREET JOHANNESBURG RAILWAY STATION TAXI RANK. RETURN. POMEROY TO JOHANNESBURG.

ALTERNATIVE 2 FROM POMEROY TAXI RANK (SHEPSTONE STREET) TURN RIGHT INTO R33 POMEROY, FOLLOW R33 TO HELPMEKAAR, FOLLOW R33 TO WILSON STREET, DUNDEE, FROM WILSON STREET TURN LEFT INTO VICTORIA STREET (R68), FROM VICTORIA STREET TURN RIGHT INTO KARL LANDMAN STREET (R68), FROM KARL LANDMAN STREET FOLLOW R68, FROM R68 TURN RIGHT INTO R621 FOLLOW R621 TO HATTINGSPRUIT, FROM HATTINGSPRUIT FOLLOW R621 TO DANNHAUSER, FROM DANNHAUSER FOLLOW R621 TO N11, TURN RIGHT N11, FOLLOW N111TO NEWCASTLE BYPASS, FROM NEWCASTLE BYPASS FOLLOW N11 TO VOLKSRUS (LAINGSNEK STREET), FROM LAINGSNEK STREET TURN LEFT INTO JOUBERT STREET, FROM JOUBERT STREET TURN RIGHT INTO DAN PIENAAR STREET (R543), FROM DAN PIENAAR STREET TURN RIGHT ONTO R23 FOLLOW R23 TO STANDERTON (BOTHA STREET), FROM BOTHA STREET TURN LEFT INTO LOMBAARD STREET, FROM LOMBAARD STREET TURN LEFT INTO KROG STREET, FROM KROG STREET EXIT STANDERTON ON R23 FOLLOW R23 PAS GREYLINGSTAD, FOLLOW R24 SES BALFOUR, FOLLOW R25 TO HEILDELBURG, AT HEILDELBURG TURN RIGHT ONTO N3 JOHANNESBURG, FOLLOW N3 TO JOHANNESBURG, FROM N3 TURN LEFT ONTO M2, FROM M2
OFF RAMP ONTO SIEMERT ROAD (M31), FROM SIEMERT ROAD (M31) FOLLOW INTO END STREET 12.2 2001BC2001BC00053078 - POMEROY TO TUGELA FERRY. FROM POMEROY TAXI (SHEPSTONE STREET) TURN LEFT ONTO R33 FOLLOW R33 TO TUGELA FERRY TAXI RANK OFF- LOAD & LOAD AND RETURN 12.3 2001BC2207BP10053084 - POMEROY TO DUNDEE FROM POMEROY TAXI RANK (SHEPSTONE STREET) TURN LEFT ONTO R33 FOLLOW R33 TO HELPMEKAAR, FOLLOW R33 TO WILSON STREET, DUNDEE, FROM WILSON STREET (R68) TURN RIGHT INTO VICTORIA STREET (R68), FROM VICTORIA STREET (R68) TURN LEFT INTO TAXI RANK OFF OCAL AND LOAD AND RETURN. 12.4 KZNNRCBC601NS115122 - FROM POMEROY TAXI RANK (SHEPSTONE STREET) TURN LEFT INTO R33, TURN RIGHT P363(EMZWENI) PASS EMSITHA OFF LOAD AND LOAD, ENTANYEZULU OFF LOAD AND LOAD, STRAIGHT TO MACHIJANE ROAD OFF LOAD AND LOAD, MKHAMU OFF LOAD AND LOAD, TURN RIGHT TO KWALIDIMBI OFF LOAD AND LOAD AND RETURN USING THE SAME ROUTE KZNNRCBC601NS115153 - FROM POMEROY TAXI RANK TURN RIGHT INTO R33, FOLLOW R33 PASS BHOVINI TURN LEFT TO P32 OFF LOAD AND LOAD, PASS MOZANE OFF LOAD AND LOAD, KWAMAYITHANQAZE OFF LOAD AND LOAD, FOLLOW HELPMEKAAR ROAD (P32) AND TURN LEFT P361 PASS DOUGLUS OFF LOAD AND LOAD, STRAIGHT TO ELENGE OFF LOAD AND LOAD AND RETURN BACK USING THE SAME ROUTE. 12.5 KZNNRCBC601NS115184 - POMEROY TO EMTHALENI FROM POMEROY TAXI RANK TURN LEFT INTO R33, FOLLOW R33 AND TURN LEFT D2287, PASS GORDIN OFF LOAD AND LOAD, GO STRAIGHT WITH D2287 TO STARS OFF LOAD AND LOAD, PASS EMTHALENI OFF LOAD AND LOAD AND RETURN USING THE SAME ROUTE. KZNNRCBC601NS115215 - FROM POMEROY TAXI RANK TURN LEFT INTO R33, FOLLOW R33, TURN RIGHT INTO P281, FOLLOW P281 PASS ESTHUBINI PICK AND DROP, FOLLOW P281 PASS KWASHANGASE PICK AND DROP, FOLLOW P281 PASS GUNJANE OFF LOAD AND LOAD, FOLLOW P281 PASS KWAMNYOVU PICK AND DROP, PASS EZWENI, PASS KWANOGEJANE, KWAKHATHELA OFF LOAD AND LOAD UP TO EMANGWENI, ESDIBE PICK AND DROP AND RETURN USING THE SAME ROUTE. 12.7 KZNNRCBC601NS115246 - POMEROY TO EMZENI FROM POMEROY TAXI RANK (SHEPSTONE STREET) TURN LEFT INTO R33, FOLLOW R33 THEN TURN RIGHT INTO P281 PASS ESTHUBINI OFFLOAD AND LOAD, FOLLOW P281 TO KWASHANGASE PICK AND DROP, FOLLOW P281 PASS KWAMNYOVU OFFLOAD AND LOAD, PASS EMZWENI PICK AND DROP 12.8 AND RETURN USING THE SAME ROUTE. KZNNRCBC601NS115277 - FROM POMEROY TAXI RANK (SHEPSTONE STREET) TURN LEFT INTO R33 FOLLOW R33 TO ROAD FOUR PICK AND DROP 12.9 RAININGS SOURCE - FROM POWER THAK HAIN (GREFSTONE STREET) TOWN LEFT INTO ASS POLLOW AS TO NOAD FOUR FICK AND DROP, PASS MAKHANKANE PICK AND DROP, PASS MQAWENI PICK AND DROP, PASS CHWAKA THEN TURN LEFT INTO D1273 FOLLOW D1273 PASS EMBONGOLWENI PICK AND DROP, PASS ESCHWAKA THEN TURN LEFT INTO D1273 FOLLOW D1273 PASS EMBONGOLWENI PICK AND DROP, PASS ESCHWAKA THEN TURN LEFT INTO ASS FOLLOW AND D1273 PASS EMBONGOLWENI PICK AND DROP, PASS ESCHWAKA THEN TURN LEFT INTO ASS FOLLOW AND D1273 PASS ESCHWAKA THEN TURN LEFT INTO ASS FOLLOW AND D1273 PASS ESCHWAKA THEN TURN LEFT INTO ASS FOLLOW AND D1273 PASS ESCHWAKA THEN TURN LEFT INTO ASS FOLLOW AND D1273 PASS ESCHWAKA THEN TURN LEFT INTO ASS FOLLOW AND D1273 PASS ESCHWAKA THEN TURN LEFT INTO ASS FOLLOW AND D1273 PASS ESCHWAKA THEN TURN LEFT INTO ASS FOLLOW AND D1273 PASS ESCHWAKA THEN TURN LEFT INTO ASS FOLLOW AND D1273 PASS ESCHWAKA THEN TURN LEFT INTO ASS FOLLOW AND D1273 PASS ESCHWAKA THEN TURN LEFT INTO ASS FOLLOW AND D1273 PASS ESCHWAKA THEN TURN LEFT INTO ASS FOLLOW AND D1273 PASS ESCHWAKA THEN TURN LEFT INTO ASS FOLLOW AND D1273 PASS ESCHWAKA THEN TURN LEFT INTO ASS FOLLOW AND D1273 PASS FOLLOW AND D12 KZNNRCBC601NS115308 - FROM POMEROY TAXI RANK (SHEPSTONE STREET) TURN LEFT INTO R33 FOLLOW R33 UP TO ROAD FOUR PICK AND DROP GWAMANDA PICK AND DROP, PASS MAKHANKANE PICK AND DROP, PASS MQAWENI PICK AND DROP, PASS CHWAKA THEN TURN LEFT INTO D1273 FOLLOW D1273 PASS EMBONGOLWENI PICK AND DROP, PASS ESKHALENI THAN TURN RIGHT TO KWAGXOBANYAWO PICK AND DROP AND RETURN 12.10 USING THE SAME ROUTE. 12.11 KZPRERC2802371 - POMEROY TO EMAHLABA FROM POMEROY TAXI RANK (SHEPSTONE STREET) TURN LEFT INTO R33 FOLLOW R33 TO ROUD FOUR PICK AND DROP TURN LEFT INTO P365 GWAMANDA PICK AND DROP PASS MAKHANKANE THEN TURN LEFT P365 PASS NTILI PICK AND DROP PASS EHAWINI, EMNGENI, EMAZABELA, EMAHLABA PICK AND DROP AND RETURN BACK USING THE SAME ROUTE. KZPRERC2802420 - POMEROY TO OTHAME
FROM POMEROY TAXI RANK (SHEPSTONE STREE) TURN LEFT INTO R33 FOLLOW R33 TO ROAD FOUR PICK AND DROP, FOLLOW GWAMANDA PICK
AND DROP, PASS MAKHANKANE PICK AND DROP, PASS MQAWENI PICK AND DROP, PASS CHWAKA THEN TURN LEFT INTO D1273 FOLLOW D1273
PASS EMBONGOL WENI PASS ESIKHALENI PICK AND DROP FOLLOW D1273 THEN TURN RIGHT KWADUMA PICK AND DROP PASS OSIZWENI PICK AND
DROP PASS EMAWELE PICK AND DROP UP TO OTHAME PICK AND DROP AND RETURN BACK USING THE SAME ROUTE. 12.12



12.13

**GAZETTE** 

LGKZNG43-2023-JAN

**REGION: ALL** 

KZPRERC2802469 - POMEROY TO GREYTOWN
FROM GREYTOWN TAXI RANK (SHEPSTONE STREET) TURN LEFT INTO R33 FOLLOW R33 PASS TUGELA FERRY PASS KOPI, PASS KEATES DRIFT,
PASS NGOME AND DROP OFF, FOLLOW R33 THEN TURN RIGHT INTO R74, FOLLOW R74 AND TURN LEFT INTO BELL STREET AND TURN LEFT INTO
SARGEANT STREET UP TO GREYTOWN TAXI RANK DROP OFF AND PICK UP AND RETURN USING THE SAME ROUTE.



USING THE SAME ROUTE.

12.12

## **GAZETTE**

LGKZNG43-2023-JAN

**REGION: ALL** 

**Application Number:** APP0149404 Gazette Number: LGKZNG43-2023-JAN 2) 3) Applicant: MW GABELA 4) Applicant Address: ID NO. 5304045939080 Association: POMEROY TAXI ASSOCIATION **POMEROY KWAZULU-NATAL Existing Licence Holder:** NOT APPLICABLE **ID NO.** NOT APPLICABLE **Existing Licence Holder Address:** 5) 6) NOT APPLICABLE Type of application: NEW OPERATING LICENCE **Operating Licence Number: NOTAVAILABLE** 7) 8) Vehicle Type: MINIBUS 1 X 15 (SEATED) + 0 (STANDING) 9) 10) Region: UMZINYATHI 11) 2001BC11008Z10053076 - APPROVED ROUTES POMEROY TAXI ASSOCIATION POMEROY TO JOHANNESBURG:
ALTERNATIVE 1 FROM: POMEROY TAXI RANK (SHEPSTONE STREET) TURN RIGHT INTO R33 POMEROY FOLLOW R33 TO HELPMEKAAR, FOLLOW R33
TO WILSON STREET, DUNDEE, FROM WILSON ST TURN LEFT INTO VICTORIA STREET (R68), FROM VICTORIA STREET TURN RIGHT INTO KARL
LANDMAN STREET (R68), FROM KARL LANDMAN STREET FOLLOW R68, FROM R68 TURN RIGHT INTO R621, FOLLOW R621 TO HATTINGSPRUIT, FROM
HATTINGSPRUIT FOLLOW R621 TO DANNHAUSER, FROM DANNHAUSER FOLLOW R621 TO N11 TURN RIGHT ONTO N11 FOLLOW N11 TO NEWCASTLE,
FROM NEWCASTLE TURN LEFT ONTO R34 (MEMEL), FOLLOW R34 TO MEMEL, FOLLOW R34 TO VREDE, FOLLOW R34 TO COMELIA (R103), FOLLOW
R103 TO VILLERS, FROM VILLERS TURN RIGHT ONTO N3, FOLLOW N3 TO HEIDELBURG, FOLLOW N3 TO JOHANNESBURG, FROM N3 TURN LEFT ONTO
M2, FROM M2 OFF- RAMP ONTO SIEMERT ROAD (M31), FROM SIMERT ROAD (M31) FOLLOW INTO END STREET, FROM END STREET OF RAMP ONTO
ANDERSON STREET, FROM ANDERSON STREET TO NUGGET STREET, FROM NUGGET STREET TURN LEFT INTO COMMISSIONER STREET, FROM DEVILLERS
STREET TURN LEFT INTO WANDERERS, FROM WANDERERS TURN LEFT INTO NOORD STREET JOHANNESBURG RAILWAY STATION TAXI RANK. 12.1 RETURN. POMEROY TO JOHANNESBURG.

ALTERNATIVE 2 FROM POMEROY TAXI RANK (SHEPSTONE STREET) TURN RIGHT INTO R33 POMEROY, FOLLOW R33 TO HELPMEKAAR, FOLLOW R33 TO WILSON STREET, DUNDEE, FROM WILSON STREET TURN LEFT INTO VICTORIA STREET (R68), FROM VICTORIA STREET TURN RIGHT INTO KARL LANDMAN STREET (R68), FROM KARL LANDMAN STREET FOLLOW R68, FROM R68 TURN RIGHT INTO R621 FOLLOW R621 TO HATTINGSPRUIT, FROM HATTINGSPRUIT FOLLOW R621 TO DANNHAUSER, FROM DANNHAUSER FOLLOW R621 TO N11, TURN RIGHT N11, FOLLOW N111TO NEWCASTLE BYPASS, FROM NEWCASTLE BYPASS FOLLOW N11 TO VOLKSRUS (LAINGSNEK STREET), FROM LAINGSNEK STREET TURN LEFT INTO JOUBERT STREET, FROM JOUBERT STREET TURN RIGHT INTO DAN PIENAAR STREET (R543), FROM DAN PIENAAR STREET TURN RIGHT ONTO R23 FOLLOW R23 TO STANDERTON (BOTHA STREET), FROM BOTHA STREET TURN LEFT INTO LOMBAARD STREET, FROM LOMBAARD STREET TURN LEFT INTO KROG STREET, FROM KROG STREET EXIT STANDERTON ON R23 FOLLOW R23 PAS GREYLINGSTAD, FOLLOW R24 SES BALFOUR, FOLLOW R25 TO HEILDELBURG, AT HEILDELBURG TURN RIGHT ONTO N3 JOHANNESBURG, FOLLOW N3 TO JOHANNESBURG, FROM N3 TURN LEFT ONTO M2, FROM M2
OFF RAMP ONTO SIEMERT ROAD (M31), FROM SIEMERT ROAD (M31) FOLLOW INTO END STREET 12.2 2001BC2001BC00053078 - POMEROY TO TUGELA FERRY. FROM POMEROY TAXI (SHEPSTONE STREET) TURN LEFT ONTO R33 FOLLOW R33 TO TUGELA FERRY TAXI RANK OFF- LOAD & LOAD AND RETURN 2001BC2001BC00053098 - FROM POMEROY TAXI ASSOCIATION TO POINT WITHIN PROVINCE OF KZN ONLY. NO PICKING UP OR SETTING DOWN OF PASSENGERS EN ROUTES. 12.3 2001BC2207BP10053084 - POMEROY TO DUNDEE 12.4 FROM POMEROY TAXI RANK (SHEPSTONE STREET) TURN LEFT ONTO R33 FOLLOW R33 TO HELPMEKAAR, FOLLOW R33 TO WILSON STREET, DUNDEE, FROM WILSON STREET (R68) TURN RIGHT INTO VICTORIA STREET (R68), FROM VICTORIA STREET (R68) TURN LEFT INTO TAXI RANK OFF KZNNRCBC601NS115122 - FROM POMEROY TAXI RANK (SHEPSTONE STREET) TURN LEFT INTO R33, TURN RIGHT P363(EMZWENI) PASS EMSITHA OFF LOAD AND LOAD, ENTANYEZULU OFF LOAD AND LOAD, STRAIGHT TO MACHIJANE ROAD OFF LOAD AND LOAD, MKHAMU OFF LOAD AND LOAD, TURN RIGHT TO KWALIDIMBI OFF LOAD AND LOAD AND RETURN USING THE SAME ROUTE. 12.5 KZNNRCBC601NS115153 - FROM POMEROY TAXI RANK TURN RIGHT INTO R33, FOLLOW R33 PASS BHOVINI TURN LEFT TO P32 OFF LOAD AND LOAD, PASS MOZANE OFF LOAD AND LOAD, KWAMAYITHANQAZE OFF LOAD AND LOAD, FOLLOW HELPMEKAAR ROAD (P32) AND TURN LEFT P361 PASS DOUGLUS OFF LOAD AND LOAD, STRAIGHT TO ELENGE OFF LOAD AND LOAD AND RETURN BACK USING THE SAME ROUTE. 12.6 KZNNRCBC601NS115184 - POMEROY TO EMTHALENI FROM POMEROY TAXI RANK TURN LEFT INTO R33, FOLLOW R33 AND TURN LEFT D2287, PASS GORDIN OFF LOAD AND LOAD, GO STRAIGHT WITH D2287 TO STARS OFF LOAD AND LOAD, PASS EMTHALENI OFF LOAD AND LOAD AND RETURN USING THE SAME ROUTE. 12.7 KZNNRCBC601NS115215 - FROM POMEROY TAXI RANK TURN LEFT INTO R33, FOLLOW R33, TURN RIGHT INTO P281, FOLLOW P281 PASS ESTHUBINI PICK AND DROP, FOLLOW P281 PASS KWASHANGASE PICK AND DROP, FOLLOW P281 PASS GUNJANE OFF LOAD AND LOAD, FOLLOW P281 PASS KWAMNYOVU PICK AND DROP, PASS EZWENI, PASS KWANOGEJANE, KWAKHATHELA OFF LOAD AND LOAD UP TO EMANGWENI, ESDIBE PICK AND DROP AND RETURN USING THE SAME ROUTE 12.9 KZNNRCBC601NS115246 - POMEROY TO EMZENI NZINIALDADI 1934 - PUMEROT TO EMZENI FROM POMEROY TAXI RANK (SHEPSTONE STREET) TURN LEFT INTO R33, FOLLOW R33 THEN TURN RIGHT INTO P281 PASS ESTHUBINI OFFLOAD AND LOAD, FOLLOW P281 TO KWASHANGASE PICK AND DROP, FOLLOW P281 PASS KWAMNYOVU OFFLOAD AND LOAD, PASS EMZWENI PICK AND DROP AND RETURN USING THE SAME ROUTE KZNNRCBC601NS115277 - FROM POMEROY TAXI RANK (SHEPSTONE STREET) TURN LEFT INTO R33 FOLLOW R33 TO ROAD FOUR PICK AND DROP, PASS GWAMANDA PICK AND DROP, PASS MAKHANKANE PICK AND DROP, PASS MQAWENI PICK AND DROP, PASS CHWAKA THEN TURN LEFT INTO D1273 FOLLOW D1273 PASS EMBONGOLWENI PICK AND DROP, PASS ESKHALENI PICK AND DROP PASS ESDAKENI PICK AND DROP, PASS KWATHISINI PICK AND DROP, PASS KWATHISINI UP TO KWANOCOMBOSHE PICK AND DROP AND RETURN BACK USING THE SAME ROUTE. 12.10 KZNNRCBC601NS115308 - FROM POMEROY TAXI RANK (SHEPSTONE STREET) TURN LEFT INTO R33 FOLLOW R33 UP TO ROAD FOUR PICK AND DROP GWAMANDA PICK AND DROP, PASS MAKHANKANE PICK AND DROP, PASS MQAWENI PICK AND DROP, PASS CHWAKA THEN TURN LEFT INTO D1273 FOLLOW D1273 PASS EMBONGOLWENI PICK AND DROP, PASS ESKHALENI THAN TURN RIGHT TO KWAGXOBANYAWO PICK AND DROP AND RETURN 12.11

KZPRERC2802371 - POMEROY TO EMAHLABA
FROM POMEROY TAXI RANK (SHEPSTONE STREET) TURN LEFT INTO R33 FOLLOW R33 TO ROUD FOUR PICK AND DROP TURN LEFT INTO P365
GWAMANDA PICK AND DROP PASS MAKHANKANE THEN TURN LEFT P365 PASS NTILI PICK AND DROP PASS EHAWINI, EMNGENI, EMAZABELA,
EMAHLABA PICK AND DROP AND RETURN BACK USING THE SAME ROUTE.



**GAZETTE** LGKZNG43-2023-JAN

**REGION: ALL** 

12.13

KZPRERC2802420 - POMEROY TO OTHAME
FROM POMEROY TAXI RANK (SHEPSTONE STREE) TURN LEFT INTO R33 FOLLOW R33 TO ROAD FOUR PICK AND DROP, FOLLOW GWAMANDA PICK
AND DROP, PASS MAKHANKANE PICK AND DROP, PASS MQAWENI PICK AND DROP, PASS CHWAKA THEN TURN LEFT INTO D1273 FOLLOW D1273
PASS EMBONGOLWENI PASS ESIKHALENI PICK AND DROP FOLLOW D1273 THEN TURN RIGHT KWADUMA PICK AND DROP PASS OSIZWENI PICK AND
DROP PASS EMAWELE PICK AND DROP UP TO OTHAME PICK AND DROP AND RETURN BACK USING THE SAME ROUTE.

12.14

KZPRERC2802469 - POMEROY TO GREYTOWN
FROM GREYTOWN TAXI RANK (SHEPSTONE STREET) TURN LEFT INTO R33 FOLLOW R33 PASS TUGELA FERRY PASS KOPI, PASS KEATES DRIFT,
PASS NGOME AND DROP OFF, FOLLOW R33 THEN TURN RIGHT INTO R74, FOLLOW R74 AND TURN LEFT INTO BELL STREET AND TURN LEFT INTO
SARGEANT STREET UP TO GREYTOWN TAXI RANK DROP OFF AND PICK UP AND RETURN USING THE SAME ROUTE.



LGKZNG43-2023-JAN

,					
۵١	Application Number: APP0149405	2)	Gazette Number: LGKZNG43-2023-JAN		
-,	Applicant: M MKHIZE ID NO. 7002285642087 Association: NQUTHU DISTRICT PIONEERS TAXI ASSOC.	4)	Applicant Address: P.O BOX 436 NQUTHU		
	Existing Licence Holder: NOT APPLICABLE ID NO. NOT APPLICABLE	6)	3135 Existing Licence Holder Address: NOT APPLICABLE		
7)	Type of application: NEW OPERATING LICENCE	8)	Operating Licence Number: NOTAVAILABLE		
9)	Vehicle Type: MINIBUS	10)	1 X 15 (SEATED) + 0 (STANDING)		
11)	Region: UMZINYATHI				
12.1	2207GY2207BP10047658 - NQUTHU TO DUNDEE				
	FROM NQUTHU TAXI RANK, INTO P36/2 INTO R68, LEFT INTO R33 INTO RETURN TO NQUTHU ALONG THE FORWARD ROUTE IN REVERSE.	VICTORIA ST	REET, RIGHT INTO SMITH STREET INTO DUNDEE TAXI RANK AND		
12.2	2207GY2207GY00047664 - NQUTU TO QHUDENI FROM NQUTHU TAXI RANK INTO AND ALONG R68 AND AND TURN RIG ALONG THE FOWARD ROUTE IN REVERSE.	HT INTO P16/3	3 TO P32 KWABALOYI QHUDENI AND RETURN TO NQUTHU WITH		
12.3	2207GY2207GY00047665 - SIBONGILE TO NQUTU FROM SIBONGILE ALONG L1993 INTO R68 AND PROCEED INTO NQUTH	IU TAXI RANK	AND RETURN.		
12.4	2207GY2207GY00047666 - MABULULWANE TO NQUTU FROM MABULULWANE SUB TAXI RANK INTO AND ALONG D1297 INTO F	R68 AND PROC	CEED TO NQUTHU TAXI RANK AND RETURN.		
12.5	2207GY2207GY00047672 - ZICOLE TO NQUTU FROM KWAMBATHA TRADING STORE INTO AND ALONG D1347,RIGHT I FORWARD ROUTE IN REVERSE.	NTO P54 AND	PROCEED TO NQUTHU TAXI RANK AND RETURN ALONG THE		
12.6	2207GY2207GY00047673 - ST. AUGUSTINE TO NQUTU FROM AUGUSTINE'S SCHOOL INTO AND ALONG D1361,RIGHT INTO R6 ROUTE IN RESERVE.	8 AND PROCE	ED TO NQUTHU TAXI RANK AND RETURN ALONG THE FORWARD		
12.7	2207GY2207GY00047674 - SILUTSHANA TO NQUTU FROM SILUTSHANA SUB RANK INTO AND ALONG R68 TO NQUTHU TAX	I RANK AND F	ETURN ALONG THE FORWARD ROUTE IN RESERVE		
12.8	2207GY2207GY00047675 - HLATHI DAM TO NQUTU FROM HLATHI DAM SUB RANK INTO AND ALONG R68 TO NQUTHU TAX				
12.9	2207GY2207GY00047676 - ISANDLWANA TO NQUTHU FROM ISANDLWANA SUB RANK INTO AND ALONG P58,TURN LEFT INTO FORWARD ROUTE IN REVERSE.	D R68 AND PR	OCEED TO NQUTHU TAXI RANK AND RETURN ALONG THE		
12.10	2207GY2207GY00047678 - NCEPHENI TO NQUTU FROM NCEPHENI SUB TAXI RANK INTO AND ALONG P58,TURN INTO R68 AND PROCEED TO NQUTHU TAXI RANK AND RETURN ALONG THE FORWARD ROUTE IN RESERVE.				
12.11	2207GY2207GY00050375 - MABULULWANE TO NQUTU FROM MABULULWANE SUB TAXI RANK INTO AND ALONG D1297 INTO F	R68 AND PROC	CEED TO NQUTHU TAXI RANK AND RETURN.		
12.12	2207GY2207GY00050409 - HLAZAKAZI TO NQUTHO FROM HLAZAKAZI SUB TAXI RANK INTO AND ALONG D1362, INTO R68 A	AND PROCEE	O TO NQUTHU TAXI RANK AND RETURN.		
12.13	2207GY2207GY00050410 - MBOKODWENI TO NQUTU FROM MBOKODWE TO NQUTHU INTO AND ALONG L1992, INTO R68 PR	OCEED TO NO	OUTHU TAXI RANK AND RETURN.		
12.14	2207GY2207GY00050411 - GRACE SUB TO NQUTU FROM GRACE SUB RANK INTO AND ALONG P53 TO NQUTHU TAXI RAN	K AND RETUR	RN.		
12.15	2207GY2207GY00050412 - GRACE SUB TO NZIMANDE FROM GRACE SUB RANK, INTO AND ALONG P54, INTO R34, RIGHT INTO	O P251 AND P	ROCEED TO NZIMANDE MINE AND RETURN.		
12.16	2207GY2207GY00050413 - GRACE SUB TO NZIMANDE FROM GRACE SUB RANK, INTO AND ALONG P54, INTO R34, RIGHT INTO	O P251 AND P	ROCEED TO NZIMANDE MINE AND RETURN.		
12.17	2207GY2207GY00050414 - GRACE SUB TO MONDLO FROM GRACE SUB RANK TO MONDLO ALONG P411 AND RETURN.				
12.18	2207GY2207GY00050415 - GRACE SUB TO DUNDEE FROM GRACE SUB RANK TO DUNDEE, INTO AND ALONG P54, LEFT INT STREET, INTO THE DUNDEE TAXI RANK AND RETURN.	TO AND ALON	G P34-2, INTO P33 INTO VICTORIA STREET, RIGHT INTO SMITH		
12.19	2207GY2207GY00050416 - GRACE SUB TO VRYHEID FROM GRACE SUB RANK TO VRYHEID, INTO AND ALONG P54, RIGHT II RANK AND RETURN,	2207GY2207GY00050416 - GRACE SUB TO VRYHEID FROM GRACE SUB RANK TO VRYHEID, INTO AND ALONG P54, RIGHT INTO AND ALONG P34-2, INTO KERK -CHURCH STREET, TO THE VRYHEID TAXI			
12.20	2207GY2207GY00050417 - GRACE SUB TO KINGSLEY FROM GRACE SUB RANK TO KINGSLEY, INTO AND ALONG P54 TO BLOODRIVER, LEFT INTO P34-2, INTO P33, LEFT INTO KINGSLEY, INTO AN APPROVED TAXI RANK AND RETURN.				
12.21	2207GY2207GY00050418 - GRACE SUB TO UTRECHT FROM GRACE SUB TAXI RANK, INTO AND ALONG P54, INTO R34 (P41),	AND PROCEE	D TO UTRECHT, LEFT INTO UTRECHT TAXI RANK AND RETURN.		
12.22	2207GY2207J510047659 - NQUTU TO NONDWENI FROM NQUTHU TAXI RANK TO NONDWENI TAXI RANK ALONG MAIN RC UP AND SETTING DOWN PASSENGERS EN ROUTE.	OAD (P36-2 AN	D RETURN ALONG THE FORWARD ROUTE IN REVERSE.(PICKING		
	2207GY2207J510047669 - NQUTHU TO EMONDLO FROM NQUTHU TO EMONDLO TAXI RANK ALONG P54,TURN OFF AT MASONDO CROSSING WHICH BECOMES R9 PICKING UP AND DROPPING OFF EN				
12.23	ROUTE AND RETURN ALONG THE FORWARD ROUTE IN REVERSE.	430NDO CHO	SSING WHICH BECOMES HE PICKING OF AND DROPPING OFF EN		



LGKZNG43-2023-JAN

	Province of KwaZulu-Natal				
1)	Application Number: APP0149410	2)	Gazette Number: LGKZNG43-2023-JAN		
3)	Applicant: VO NKOSI	4)	Applicant Address:		
	ID NO. 6903295589088 Association: NQUTHU DISTRICT PIONEERS TAXI ASSOC.		P.O BOX 436 NQUTHU		
			3135		
5)	Existing Licence Holder: NOT APPLICABLE ID NO. NOT APPLICABLE	6)	Existing Licence Holder Address: NOT APPLICABLE		
7)	Type of application: NEW OPERATING LICENCE	8)	Operating Licence Number: NOTAVAILABLE		
9)	Vehicle Type: MINIBUS	10)	1 X 15 (SEATED) + 0 (STANDING)		
11)	Region: UMZINYATHI				
12.1	2207GY2207BP10047658 - NQUTHU TO DUNDEE				
	FROM NQUTHU TAXI RANK, INTO P36/2 INTO R68, LEFT INTO R33 INTO RETURN TO NQUTHU ALONG THE FORWARD ROUTE IN REVERSE.	VICTORIA ST	REET, RIGHT INTO SMITH STREET INTO DUNDEE TAXI RANK AND		
12.2	2207GY2207GY00047664 - NQUTU TO QHUDENI FROM NQUTHU TAXI RANK INTO AND ALONG R68 AND AND TURN RIGI ALONG THE FOWARD ROUTE IN REVERSE.	HT INTO P16/3	B TO P32 KWABALOYI QHUDENI AND RETURN TO NQUTHU WITH		
12.3	2207GY2207GY00047665 - SIBONGILE TO NQUTU FROM SIBONGILE ALONG L1993 INTO R68 AND PROCEED INTO NQUTH	U TAXI RANK	AND RETURN.		
12.4	2207GY2207GY00047666 - MABULULWANE TO NQUTU FROM MABULULWANE SUB TAXI RANK INTO AND ALONG D1297 INTO F	R68 AND PROC	CEED TO NQUTHU TAXI RANK AND RETURN.		
12.5	2207GY2207GY00047672 - ZICOLE TO NQUTU FROM KWAMBATHA TRADING STORE INTO AND ALONG D1347,RIGHT II FORWARD ROUTE IN REVERSE.	NTO P54 AND	PROCEED TO NOUTHU TAXI RANK AND RETURN ALONG THE		
12.6	2207GY2207GY00047673 - ST. AUGUSTINE TO NQUTU FROM AUGUSTINE'S SCHOOL INTO AND ALONG D1361,RIGHT INTO R68 ROUTE IN RESERVE.	8 AND PROCE	ED TO NQUTHU TAXI RANK AND RETURN ALONG THE FORWARD		
12.7	2207GY2207GY00047674 - SILUTSHANA TO NQUTU FROM SILUTSHANA SUB RANK INTO AND ALONG R68 TO NQUTHU TAX	I RANK AND F	RETURN ALONG THE FORWARD ROUTE IN RESERVE		
12.8	2207GY2207GY00047675 - HLATHI DAM TO NQUTU FROM HLATHI DAM SUB RANK INTO AND ALONG R68 TO NQUTHU TAXI	RANK AND R	ETURN ALONG THE FORWARD ROUTE IN RESERVE.		
12.9	2207GY2207GY00047676 - ISANDLWANA TO NQUTHU FROM ISANDLWANA SUB RANK INTO AND ALONG P58,TURN LEFT INTO FORWARD ROUTE IN REVERSE.	R68 AND PR	OCEED TO NQUTHU TAXI RANK AND RETURN ALONG THE		
12.10	2207GY2207GY00047678 - NCEPHENI TO NQUTU FROM NCEPHENI SUB TAXI RANK INTO AND ALONG P58,TURN INTO R6 ROUTE IN RESERVE.	88 AND PROCE	EED TO NQUTHU TAXI RANK AND RETURN ALONG THE FORWARD		
12.11	2207GY2207GY00050375 - MABULULWANE TO NQUTU FROM MABULULWANE SUB TAXI RANK INTO AND ALONG D1297 INTO F	R68 AND PROC	CEED TO NQUTHU TAXI RANK AND RETURN.		
12.12	2207GY2207GY00050409 - HLAZAKAZI TO NQUTHO FROM HLAZAKAZI SUB TAXI RANK INTO AND ALONG D1362, INTO R68 A	AND PROCEE	O TO NQUTHU TAXI RANK AND RETURN.		
12.13	2207GY2207GY00050410 - MBOKODWENI TO NQUTU FROM MBOKODWE TO NQUTHU INTO AND ALONG L1992, INTO R68 PRO	OCEED TO NO	QUTHU TAXI RANK AND RETURN.		
12.14	2207GY2207GY00050411 - GRACE SUB TO NQUTU FROM GRACE SUB RANK INTO AND ALONG P53 TO NQUTHU TAXI RAN	K AND RETUR	RN.		
12.15	2207GY2207GY00050412 - GRACE SUB TO NZIMANDE FROM GRACE SUB RANK, INTO AND ALONG P54, INTO R34, RIGHT INTO	D P251 AND P	ROCEED TO NZIMANDE MINE AND RETURN.		
12.16	2207GY2207GY00050413 - GRACE SUB TO NZIMANDE FROM GRACE SUB RANK, INTO AND ALONG P54, INTO R34, RIGHT INTO	D P251 AND P	ROCEED TO NZIMANDE MINE AND RETURN.		
12.17	2207GY2207GY00050414 - GRACE SUB TO MONDLO FROM GRACE SUB RANK TO MONDLO ALONG P411 AND RETURN.				
12.18	2207GY2207GY00050415 - GRACE SUB TO DUNDEE FROM GRACE SUB RANK TO DUNDEE, INTO AND ALONG P54, LEFT INT STREET, INTO THE DUNDEE TAXI RANK AND RETURN.	2207GY2207GY00050415 - GRACE SUB TO DUNDEE FROM GRACE SUB RANK TO DUNDEE, INTO AND ALONG P54, LEFT INTO AND ALONG P34-2, INTO P33 INTO VICTORIA STREET, RIGHT INTO SMITH			
12.19	2207GY2207GY00050416 - GRACE SUB TO VRYHEID FROM GRACE SUB RANK TO VRYHEID, INTO AND ALONG P54, RIGHT IN RANK AND RETURN,	2207GY2207GY00050416 - GRACE SUB TO VRYHEID FROM GRACE SUB RANK TO VRYHEID, INTO AND ALONG P54, RIGHT INTO AND ALONG P34-2, INTO KERK -CHURCH STREET, TO THE VRYHEID TAXI			
12.20	2207GY2207GY00050417 - GRACE SUB TO KINGSLEY FROM GRACE SUB RANK TO KINGSLEY, INTO AND ALONG P54 TO BLOODRIVER, LEFT INTO P34-2, INTO P33, LEFT INTO KINGSLEY, INTO AN APPROVED TAXI RANK AND RETURN.				
12.21	2207GY2207GY00050418 - GRACE SUB TO UTRECHT FROM GRACE SUB TAXI RANK, INTO AND ALONG P54, INTO R34 (P41), .	AND PROCEE	D TO UTRECHT, LEFT INTO UTRECHT TAXI RANK AND RETURN.		
12.22	2207GY2207J510047659 - NQUTU TO NONDWENI FROM NQUTHU TAXI RANK TO NONDWENI TAXI RANK ALONG MAIN RC UP AND SETTING DOWN PASSENGERS EN ROUTE.	)AD (P36-2 AN	D RETURN ALONG THE FORWARD ROUTE IN REVERSE.(PICKING		
12.23	2207GY2207J510047669 - NQUTHU TO EMONDLO FROM NQUTHU TO EMONDLO TAXI RANK ALONG P54,TURN OFF AT MA ROUTE AND RETURN ALONG THE FORWARD ROUTE IN REVERSE.	ASONDO CRO	SSING WHICH BECOMES R9 PICKING UP AND DROPPING OFF EN		
12.24	2207J52207J500047660 - NONDWENI TO VRYHEID FROM NONDWENI INTO ALONG P63-2,LEFT INTO R48(P59-4) AND PROC R34 AND PROCEED INTO AND ALONG EAST STREET,LEFT INTO CHURC FORWARD ROUTE IN RESERVE.				



LGKZNG43-2023-JAN

	Province of KwaZulu-Natal				
1)	Application Number: APP0149411	2)	Gazette Number: LGKZNG43-2023-JAN		
3)	Applicant: TM KUNENE	4)	Applicant Address:		
	ID NO. 7905151199083 Association: NQUTHU DISTRICT PIONEERS TAXI ASSOC.		P.O BOX 436 NQUTHU		
			3135		
5)	Existing Licence Holder: NOT APPLICABLE ID NO. NOT APPLICABLE	6)	Existing Licence Holder Address: NOT APPLICABLE		
7)	Type of application: NEW OPERATING LICENCE	8)	Operating Licence Number: NOTAVAILABLE		
9)	Vehicle Type: MINIBUS	10)	1 X 15 (SEATED) + 0 (STANDING)		
11)	Region: UMZINYATHI				
12.1	2207GY2207BP10047658 - NQUTHU TO DUNDEE	·			
	FROM NQUTHU TAXI RANK, INTO P36/2 INTO R68, LEFT INTO R33 INTO RETURN TO NQUTHU ALONG THE FORWARD ROUTE IN REVERSE.	VICTORIA ST	REET, RIGHT INTO SMITH STREET INTO DUNDEE TAXI RANK AND		
12.2	2207GY2207GY00047664 - NQUTU TO QHUDENI FROM NQUTHU TAXI RANK INTO AND ALONG R68 AND AND TURN RIG ALONG THE FOWARD ROUTE IN REVERSE.	GHT INTO P16/3	3 TO P32 KWABALOYI QHUDENI AND RETURN TO NQUTHU WITH		
12.3	2207GY2207GY00047665 - SIBONGILE TO NQUTU FROM SIBONGILE ALONG L1993 INTO R68 AND PROCEED INTO NQUTI	HU TAXI RANK	AND RETURN.		
12.4	2207GY2207GY00047666 - MABULULWANE TO NQUTU FROM MABULULWANE SUB TAXI RANK INTO AND ALONG D1297 INTO		CEED TO MOLITHI LTAYL DANK AND DETLIDA		
12.5	2207GY2207GY00047672 - ZICOLE TO NQUTU	NOO AND FROM	SEED TO INQUITIO TAXI HAINK AIND RETURN.		
	FROM KWAMBATHA TRADING STORE INTO AND ALONG D1347,RIGHT FORWARD ROUTE IN REVERSE.	INTO P54 AND	PROCEED TO NQUTHU TAXI RANK AND RETURN ALONG THE		
12.6	2207GY2207GY00047673 - ST. AUGUSTINE TO NQUTU FROM AUGUSTINE'S SCHOOL INTO AND ALONG D1361,RIGHT INTO REPORT IN RESERVE.	68 AND PROCE	ED TO NQUTHU TAXI RANK AND RETURN ALONG THE FORWARD		
12.7	2207GY2207GY00047674 - SILUTSHANA TO NQUTU FROM SILUTSHANA SUB RANK INTO AND ALONG R68 TO NQUTHU TAX	XI RANK AND F	RETURN ALONG THE FORWARD ROUTE IN RESERVE		
12.8	2207GY2207GY00047675 - HLATHI DAM TO NQUTU FROM HLATHI DAM SUB RANK INTO AND ALONG R68 TO NQUTHU TAX	(I RANK AND R	ETURN ALONG THE FORWARD ROUTE IN RESERVE.		
12.9	2207GY2207GY00047676 - ISANDLWANA TO NQUTHU FROM ISANDLWANA SUB RANK INTO AND ALONG P58,TURN LEFT INTO FORWARD ROUTE IN REVERSE.	O R68 AND PR	OCEED TO NOUTHU TAXI RANK AND RETURN ALONG THE		
12.10	2207GY2207GY00047678 - NCEPHENI TO NQUTU FROM NCEPHENI SUB TAXI RANK INTO AND ALONG P58,TURN INTO R ROUTE IN RESERVE.	68 AND PROC	EED TO NQUTHU TAXI RANK AND RETURN ALONG THE FORWARD		
12.11	2207GY2207GY00050375 - MABULULWANE TO NQUTU FROM MABULULWANE SUB TAXI RANK INTO AND ALONG D1297 INTO	R68 AND PRO	CEED TO NQUTHU TAXI RANK AND RETURN.		
12.12	2207GY2207GY00050409 - HLAZAKAZI TO NQUTHO FROM HLAZAKAZI SUB TAXI RANK INTO AND ALONG D1362, INTO R68	AND PROCEE	D TO NQUTHU TAXI RANK AND RETURN.		
12.13	2207GY2207GY00050410 - MBOKODWENI TO NQUTU FROM MBOKODWE TO NQUTHU INTO AND ALONG L1992, INTO R68 PF	ROCEED TO NO	QUTHU TAXI RANK AND RETURN.		
12.14	2207GY2207GY00050411 - GRACE SUB TO NQUTU FROM GRACE SUB RANK INTO AND ALONG P53 TO NQUTHU TAXI RAN	NK AND RETU	RN.		
12.15	2207GY2207GY00050412 - GRACE SUB TO NZIMANDE FROM GRACE SUB RANK, INTO AND ALONG P54, INTO R34, RIGHT INT	O P251 AND P	ROCEED TO NZIMANDE MINE AND RETURN.		
12.16	2207GY2207GY00050413 - GRACE SUB TO NZIMANDE FROM GRACE SUB RANK, INTO AND ALONG P54, INTO R34, RIGHT INT	O P251 AND P	ROCEED TO NZIMANDE MINE AND RETURN.		
12.17	2207GY2207GY00050414 - GRACE SUB TO MONDLO FROM GRACE SUB RANK TO MONDLO ALONG P411 AND RETURN.				
12.18	2207GY2207GY00050415 - GRACE SUB TO DUNDEE FROM GRACE SUB RANK TO DUNDEE, INTO AND ALONG P54, LEFT IN STREET, INTO THE DUNDEE TAXI RANK AND RETURN.	TO AND ALON	G P34-2, INTO P33 INTO VICTORIA STREET, RIGHT INTO SMITH		
12.19	2207GY2207GY00050416 - GRACE SUB TO VRYHEID	2207GY2207GY00050416 - GRACE SUB TO VRYHEID FROM GRACE SUB RANK TO VRYHEID, INTO AND ALONG P54, RIGHT INTO AND ALONG P34-2, INTO KERK -CHURCH STREET, TO THE VRYHEID TAXI			
12.20	2207GY2207GY00050417 - GRACE SUB TO KINGSLEY FROM GRACE SUB RANK TO KINGSLEY, INTO AND ALONG P54 TO BLC APPROVED TAXI RANK AND RETURN.	2207GY2207GY00050417 - GRACE SUB TO KINGSLEY FROM GRACE SUB RANK TO KINGSLEY, INTO AND ALONG P54 TO BLOODRIVER, LEFT INTO P34-2, INTO P33, LEFT INTO KINGSLEY, INTO AN			
12.21	2207GY2207GY00050418 - GRACE SUB TO UTRECHT FROM GRACE SUB TAXI RANK, INTO AND ALONG P54, INTO R34 (P41),	AND PROCEE	D TO UTRECHT, LEFT INTO UTRECHT TAXI RANK AND RETURN.		
12.22	2207GY2207J510047659 - NQUTU TO NONDWENI FROM NQUTHU TAXI RANK TO NONDWENI TAXI RANK ALONG MAIN ROUP AND SETTING DOWN PASSENGERS EN ROUTE.	OAD (P36-2 AN	D RETURN ALONG THE FORWARD ROUTE IN REVERSE.(PICKING		
12.23	2207GY2207J510047669 - NQUTHU TO EMONDLO FROM NQUTHU TO EMONDLO TAXI RANK ALONG P54, TURN OFF AT MASONDO CROSSING WHICH BECOMES R9 PICKING UP AND DROPPING OFF EN ROUTE AND RETURN ALONG THE FORWARD ROUTE IN REVERSE.				
12.24	2207J52207J500047660 - NONDWENI TO VRYHEID FROM NONDWENI INTO ALONG P63-2,LEFT INTO R48(P59-4) AND PRO R34 AND PROCEED INTO AND ALONG EAST STREET,LEFT INTO CHUR FORWARD ROUTE IN RESERVE.				



LGKZNG43-2023-JAN

	Province of	KwaZulu-Natal		REGION: ALL		
1)	Application Number: APP014941	2	2)	Gazette Number: LGKZNG43-2023-JAN		
3)	Applicant: TM MTHEMBU ID NO. 6703205418083 Association: NQUTHU DISTRICT	PIONEERS TAXI ASSOC.	4)	Applicant Address: PO BOX 436 NQUTHU		
5)	Existing Licence Holder: NOT AF ID NO. NOT APPLICABLE	PLICABLE	6)	3135 Existing Licence Holder Address: NOT APPLICABLE		
7)	Type of application: NEW OPERA	ATING LICENCE	8)	Operating Licence Number: NOTAVAILABLE		
9)	Vehicle Type: MINIBUS Region: UMZINYATHI		10)	1 X 15 (SEATED) + 0 (STANDING)		
11)	2207GY2207BP10047658 - NQUTHU	TO DUNDEF				
		36/2 INTO R68, LEFT INTO R33 INTO	O VICTORIA STF	REET, RIGHT INTO SMITH STREET INTO DUNDEE TAXI RANK AND		
12.2	2207GY2207GY00047664 - NQUTU T FROM NQUTHU TAXI RANK INTO AI ALONG THE FOWARD ROUTE IN RE	ND ALONG R68 AND AND TURN RI	GHT INTO P16/3	TO P32 KWABALOYI QHUDENI AND RETURN TO NQUTHU WITH		
12.3	2207GY2207GY00047665 - SIBONGI FROM SIBONGILE ALONG L1993 IN		THU TAXI RANK	AND RETURN.		
12.4	2207GY2207GY00047666 - MABULU FROM MABULULWANE SUB TAXI R		R68 AND PROC	EED TO NQUTHU TAXI RANK AND RETURN.		
12.5	2207GY2207GY00047672 - ZICOLE FROM KWAMBATHA TRADING STO FORWARD ROUTE IN REVERSE.		INTO P54 AND	PROCEED TO NOUTHU TAXI RANK AND RETURN ALONG THE		
12.6	2207GY2207GY00047673 - ST. AUG FROM AUGUSTINE'S SCHOOL INTO ROUTE IN RESERVE.		868 AND PROCE	ED TO NQUTHU TAXI RANK AND RETURN ALONG THE FORWARD		
12.7	2207GY2207GY00047674 - SILUTSH FROM SILUTSHANA SUB RANK INT		AXI RANK AND R	ETURN ALONG THE FORWARD ROUTE IN RESERVE		
12.8	2207GY2207GY00047675 - HLATHI [ FROM HLATHI DAM SUB RANK INTO		XI RANK AND RE	ETURN ALONG THE FORWARD ROUTE IN RESERVE.		
12.9	2207GY2207GY00047676 - ISANDLV FROM ISANDLWANA SUB RANK INT FORWARD ROUTE IN REVERSE.		TO R68 AND PRO	OCEED TO NQUTHU TAXI RANK AND RETURN ALONG THE		
12.10	2207GY2207GY00047678 - NCEPHE FROM NCEPHENI SUB TAXI RANK I ROUTE IN RESERVE.		R68 AND PROCE	EED TO NQUTHU TAXI RANK AND RETURN ALONG THE FORWARD		
12.11	2207GY2207GY00050375 - MABULU FROM MABULULWANE SUB TAXI R		R68 AND PROC	EED TO NQUTHU TAXI RANK AND RETURN.		
12.12	2207GY2207GY00050409 - HLAZAKA FROM HLAZAKAZI SUB TAXI RANK		3 AND PROCEED	) TO NQUTHU TAXI RANK AND RETURN.		
12.13	2207GY2207GY00050410 - MBOKOE FROM MBOKODWE TO NQUTHU IN	)WENI TO NQUTU TO AND ALONG L1992, INTO R68 P	ROCEED TO NO	UTHU TAXI RANK AND RETURN.		
12.14	2207GY2207GY00050411 - GRACE S FROM GRACE SUB RANK INTO AND		NK AND RETUR	iN.		
12.15	2207GY2207GY00050412 - GRACE S FROM GRACE SUB RANK, INTO AN		TO P251 AND PF	ROCEED TO NZIMANDE MINE AND RETURN.		
12.16	2207GY2207GY00050413 - GRACE S FROM GRACE SUB RANK, INTO AN		TO P251 AND PF	ROCEED TO NZIMANDE MINE AND RETURN.		
12.17	2207GY2207GY00050414 - GRACE S FROM GRACE SUB RANK TO MONE					
12.18	FROM GRACE SUB RANK TO DUND	2207GY2207GY00050415 - GRACE SUB TO DUNDEE FROM GRACE SUB RANK TO DUNDEE, INTO AND ALONG P54, LEFT INTO AND ALONG P34-2, INTO P33 INTO VICTORIA STREET, RIGHT INTO SMITH STREET, INTO THE DUNDEE TAXI RANK AND RETURN.				
12.19	2207GY2207GY20050416 - GRACE SUB TO VRYHEID FROM GRACE SUB RANK TO VRYHEID, INTO AND ALONG P54, RIGHT INTO AND ALONG P34-2, INTO KERK -CHURCH STREET, TO THE VRYHEID TAXI RANK AND RETURN,					
12.20	2207GY2207GY20050417 - GRACE SUB TO KINGSLEY FROM GRACE SUB RANK TO KINGSLEY, INTO AND ALONG P54 TO BLOODRIVER, LEFT INTO P34-2, INTO P33, LEFT INTO KINGSLEY, INTO AN APPROVED TAXI RANK AND RETURN.					
12.21		2207GY2207GY00050418 - GRACE SUB TO UTRECHT FROM GRACE SUB TAXI RANK, INTO AND ALONG P54, INTO R34 (P41), AND PROCEED TO UTRECHT, LEFT INTO UTRECHT TAXI RANK AND RETURN.				
12.22	FROM NQUTHU TAXI RANK TO NON	2207GY2207J510047659 - NQUTU TO NONDWENI FROM NQUTHU TAXI RANK TO NONDWENI TAXI RANK ALONG MAIN ROAD (P36-2 AND RETURN ALONG THE FORWARD ROUTE IN REVERSE.(PICKING UP AND SETTING DOWN PASSENGERS EN ROUTE.				
12.23	2207GY2207J510047669 - NQUTHU FROM NQUTHU TO EMONDLO TAX ROUTE AND RETURN ALONG THE	I RANK ALONG P54, TURN OFF AT N	MASONDO CROS	SSING WHICH BECOMES R9 PICKING UP AND DROPPING OFF EN		
12.24		3-2,LEFT INTO R48(P59-4) AND PRO		DLO - VRYHEID ROAD CROSSING WHICH IS R17, TURN LEFT INTO ID TURN LEFT INTO VRYHEID TAXI RANK AND RETURN ALONG		



LGKZNG43-2023-JAN

1)	Application Number: APP0149415	2)	Gazette Number: LGKZNG43-2023-JAN
3)	Applicant: X PAMLA ID NO. 8304115586081 Association: UMZIMKHULU TAXI OWNERS ASSOCIATION	4)	Applicant Address: P O BOX 98791 IBISI LOCATION UMZIMKULU
5)	Existing Licence Holder: NOT APPLICABLE ID NO. NOT APPLICABLE	6)	3297 Existing Licence Holder Address: NOT APPLICABLE
7)	Type of application: NEW OPERATING LICENCE	8)	Operating Licence Number: NOTAVAILABLE
9)	Vehicle Type: MINIBUS	10)	1 X 15 (SEATED) + 0 (STANDING)
11)	Region: HARRY GWALA	10)	1 X 13 (OLATED) + 0 (OTANDINA)
12.1	3100LL21007710047955 - FROM UMZIMKULU TO DESTINATION :HARDING FR	ON 1 111 47	IMAZULU TAVI DANIZ TUDNI DICUT JOINI DEC DOCCED AND DACC
12.1	CLYDESDALE PROCEED AND PASS IBISI TOWNSHIP PROCEED AND PASS IS RIGHT TO RIETVLEI TAXI RANK AND HOSPITAL THERE ARE DROP-OFF AND TURN LEFT AT MAGALELA JOIN N2 DROP-OFF AND PICK-UPS PROCEED AN STREET PROCEED AND TURN LEFT JOIN FIELD STREET TO HARDING TAXI	RIETVLEI PICK-UP ID TURN	I SECONDARY SENIOR SECONDARY SCHOOL PROCEED AND TURN I'S RETURN BACK AND TURN RIGHT JOIN R56 PROCEED ABND RIGHT JOIN MARCHISON STREET AND CROSS MASGRAVE
12.2	3100LL21009Z10047056 - FROM UMZIMKULU TAXI RANK TURN RIGHT JOIN R PROCEED AND PASS RIETVLEI LOCATION PROCEED AND PASS NGQUMAR PROCEED AND JOIN HOPE STREET TURN RIGHT JOIN DOWER STREET TO I	HENI JU	CTION PROCEED AND TURN RIGHT JOIN R56, PASS WIMPY
12.3	3100LL2100D510047050 - UMZIMKULU TO MATATIELE FROM UMZIMKULU TAXI RANK TURN RIGHT JOIN R56 PASS CLYDESDALE P TURN RIGHT JOIN R56 PASS WIMPY, PROCEED JOIN HOPE STREET PROCEI JOIN MARKET STREET TO MATATIELE TAXI RANK AND RETURN ON THE SAI	ED AND 1	FURN LEFT JOIN R56 PASS CEDAVILLE PROCEED AND TURN RIGHT
12.4	3100LL22068T10047952 - UMZIMKULU - PIETERMARITZBURG		
	FROM UMZIMKHULU TAXI RANK TURN LEFT JOIN R56 PASS IXOPO PROCEE JOIN ALEXANDER PROCEED TURN LEFT JOIN CHIEF ALBERT STREET PROC JOIN BOSCHOF TURN LEFT TO SHOPRITE PIETERMARITZBURG TAXI RANK	CEED TU	RN RIGHT JOIN LANGALIBALELE STREET PROCEED TURN LEFT
12.5	3100LL2206LS10047062 - UMZIMKHULU TO DURBAN UMZIMKHULU TAXI RANK TURN LEFT JOIN R56 PROCEED PASS IXOPO PAS N3 PASS CAMPEDOWN PASS MARIAN HILL TOLL PLAZA PROCEED AND TU ROAD PROCEED JOIN M31 OLD MAIN ROAD (DROP OFF) AND PROCEED AN TURN RIGHT TO BEREA ROAD JOIN WEST STREET AND TURN LEFT TO BRO	JRN LEFT D TURN I	FTO M1 RICHMOND ROAD OFF RAMP TURN LEFT TO RICHMOND RIGHT TO CROMPTON ROAD TURN LEFT TO M13 PROCEED AND
	PINETOWN ALTERNATIVE ROUTE: FROM UMZIMKULU TAXI RANK TURN RIGI JOIN N3 TAKE M13 OFF RAMP PROCEED ON M13 TURN LEFT TO M31 OLD M LEFT TO M13 JOIN N3 PROCEED TURN RIGHT TO BEREA ROAD JOIN WEST THEATRE LANE TAXI RANK.	IAIN ROA	D (DROP OFF PROCEED AND TURN RIGHT TO CROMPTON TURN
	RETURN ROUTE:FROM THEATRE LANE TAXI RANK JOIN WEST STREET TUP MARIAN HILL,PASS CAMPER DOWN TURN LEFT TO UMLAAS ROAD TURN LEUMZIMKHULU TAXI RANK.		
12.6	3100LL3100Ll10047063 - UMZIMKULU - UMTATA		
	FROM UMZIMKULU TAXI RANK TURN RIGHT JOIN R56 PASS CLYDESDALE LI RIETVLEI LOCATION AND HOSPITAL PROCEED AND TURN LEFT JOIN N2 PA: THERE ARE DROP OFFS PROCEED AND PASS TSOLO BRANCH PROCEED P JOIN EAGLE STREET TO UMTATA MAIN TAXI RANK AND RETURN ON THE SA	SS MT. A	YLIFF PASS MT. FRERE. THERE ARE DROP OFFS, PASS QUMBU. RTH CREST CROSS UMTATA BRIDGE PROCEED AND TURN RIGHT.
12.7	3100LL3100LL00047956 - UMZIMKULU - RIETVLEI		
	FROM UMZIMKHULU TAXI RANK TURN RIGHT JOIN R56 PROCEED AND PASS PICK-UPS PASS STRAL HOEK BRANCH (DROP-OFF & PICK-UPS) PROCEED TO BUZE & S.G. MATUGULU BRIDGE, TO MLOZANA (DROP-OFFS & PICK-UPS) PROCEED AND & PICK-UPS) PROCEED & CROSS ELUCINGWENI BRIDGE TO KOKSHILL STO PICKUPS) PROCEED TO KWANKOSI STOP (DROP-OFFS & PICK-UPS) PROCEED TO KWANKOSI STOP (DROP-OFFS & PICK-UPS) PROCEED TO KWANKOSI STOP (DROP-OFFS & PICK-UPS) PROCESS AND PASS KWANOBILA SCHOOL & RIETVLEI J.S.S. PERHAWUKA BRANCH TURN RIGHT TAXI RANK AND RETURN ON THE SAME	TO ELUTI DAMOYI CROSS DP (DROF ESS & PA PROCEEL	HUMENI THERE ARE (DROP-OFFS & PICK UPS) PROCESS TO THERE ARE (DROP-OFFS & PICK-UPS) PROCEED AND CROSS IB-ID LOCATION TO ESIMPINTSHWEI & ESIHLAHLENI (DROP-OFFS POFF & PICKUPS) PROCEED TO KWANKOSI STOP (DROP-OFF & SS GRAVE YARD TO PHOLAPAKI & MAHOBE BRANCH (DROP-OFFS
12.8	3100LL31000500047954 - FROM UMZIMKHULU TAXI RANK TURN LEFT JOIN F HOPEWELL BRANCH AND TURN LEFT JOIN MARGARET STREET PASS IXOP TAXI RANK AND RETURN ONTHE ROUTE. N.B.THERE ARE PICK-UPS AND DROP-OFFS ALONG THE WAY.		



LGKZNG43-2023-JAN

1)	Application Number: APP0149419	2)	Gazette Number: LGKZNG43-2023-JAN		
3)	Applicant: NC MOTLOUNG	4)	Applicant Address:		
	ID NO. 7204160498086 Association: NQUTHU DISTRICT PIONEERS TAXI ASSOC.		P.O BOX 436 NQUTHU		
			3135		
5)	Existing Licence Holder: NOT APPLICABLE ID NO. NOT APPLICABLE	6)	Existing Licence Holder Address: NOT APPLICABLE		
7)	Type of application: NEW OPERATING LICENCE	8)	Operating Licence Number: NOTAVAILABLE		
9)	Vehicle Type: MINIBUS Region: UMZINYATHI	10)	1 X 15 (SEATED) + 0 (STANDING)		
11) 12.1	2207GY2207BP10047658 - NQUTHU TO DUNDEE				
	FROM NQUTHU TAXI RANK, INTO P36/2 INTO R68, LEFT INTO R33 INTO VICT RETURN TO NQUTHU ALONG THE FORWARD ROUTE IN REVERSE.	ORIA ST	REET, RIGHT INTO SMITH STREET INTO DUNDEE TAXI RANK AND		
12.2	2207GY2207GY00047664 - NQUTU TO QHUDENI FROM NQUTHU TAXI RANK INTO AND ALONG R68 AND AND TURN RIGHT IN ALONG THE FOWARD ROUTE IN REVERSE.	NTO P16/	3 TO P32 KWABALOYI QHUDENI AND RETURN TO NQUTHU WITH		
12.3	2207GY2207GY00047665 - SIBONGILE TO NQUTU FROM SIBONGILE ALONG L1993 INTO R68 AND PROCEED INTO NQUTHU TA	XI RANK	AND RETURN.		
12.4	2207GY2207GY00047666 - MABULULWANE TO NQUTU FROM MABULULWANE SUB TAXI RANK INTO AND ALONG D1297 INTO R68 A	ND PRO	CEED TO NQUTHU TAXI RANK AND RETURN.		
12.5	2207GY2207GY00047672 - ZICOLE TO NQUTU FROM KWAMBATHA TRADING STORE INTO AND ALONG D1347,RIGHT INTO FORWARD ROUTE IN REVERSE.	P54 AND	PROCEED TO NQUTHU TAXI RANK AND RETURN ALONG THE		
12.6	2207GY2207GY00047673 - ST. AUGUSTINE TO NQUTU FROM AUGUSTINE'S SCHOOL INTO AND ALONG D1361,RIGHT INTO R68 AND ROUTE IN RESERVE.	D PROCE	EED TO NQUTHU TAXI RANK AND RETURN ALONG THE FORWARD		
12.7	2207GY2207GY00047674 - SILUTSHANA TO NQUTU FROM SILUTSHANA SUB RANK INTO AND ALONG R68 TO NQUTHU TAXI RAN	NK AND F	RETURN ALONG THE FORWARD ROUTE IN RESERVE		
12.8	2207GY2207GY00047675 - HLATHI DAM TO NQUTU FROM HLATHI DAM SUB RANK INTO AND ALONG R68 TO NQUTHU TAXI RAN	IK AND R	ETURN ALONG THE FORWARD ROUTE IN RESERVE.		
12.9	2207GY2207GY00047676 - ISANDLWANA TO NQUTHU FROM ISANDLWANA SUB RANK INTO AND ALONG P58,TURN LEFT INTO R68 FORWARD ROUTE IN REVERSE.	3 AND PR	OCEED TO NQUTHU TAXI RANK AND RETURN ALONG THE		
12.10	2207GY2207GY00047678 - NCEPHENI TO NQUTU FROM NCEPHENI SUB TAXI RANK INTO AND ALONG P58,TURN INTO R68 AN ROUTE IN RESERVE.	ID PROC	EED TO NQUTHU TAXI RANK AND RETURN ALONG THE FORWARD		
12.11	2207GY2207GY00050375 - MABULULWANE TO NQUTU FROM MABULULWANE SUB TAXI RANK INTO AND ALONG D1297 INTO R68 A	ND PRO	CEED TO NQUTHU TAXI RANK AND RETURN.		
12.12	2207GY2207GY00050409 - HLAZAKAZI TO NQUTHO FROM HLAZAKAZI SUB TAXI RANK INTO AND ALONG D1362, INTO R68 AND I	PROCEE	D TO NQUTHU TAXI RANK AND RETURN.		
12.13	2207GY2207GY00050410 - MBOKODWENI TO NQUTU FROM MBOKODWE TO NQUTHU INTO AND ALONG L1992, INTO R68 PROCES	ED TO NO	QUTHU TAXI RANK AND RETURN.		
12.14	2207GY2207GY00050411 - GRACE SUB TO NQUTU FROM GRACE SUB RANK INTO AND ALONG P53 TO NQUTHU TAXI RANK AN	D RETUI	RN.		
12.15	2207GY2207GY00050412 - GRACE SUB TO NZIMANDE FROM GRACE SUB RANK, INTO AND ALONG P54, INTO R34, RIGHT INTO P25	51 AND P	ROCEED TO NZIMANDE MINE AND RETURN.		
12.16	2207GY2207GY00050413 - GRACE SUB TO NZIMANDE FROM GRACE SUB RANK, INTO AND ALONG P54, INTO R34, RIGHT INTO P25	51 AND P	ROCEED TO NZIMANDE MINE AND RETURN.		
12.17	2207GY2207GY00050414 - GRACE SUB TO MONDLO FROM GRACE SUB RANK TO MONDLO ALONG P411 AND RETURN.				
12.18	2207GY2207GY00050415 - GRACE SUB TO DUNDEE FROM GRACE SUB RANK TO DUNDEE, INTO AND ALONG P54, LEFT INTO AN STREET, INTO THE DUNDEE TAXI RANK AND RETURN.	2207GY2207GY00050415 - GRACE SUB TO DUNDEE FROM GRACE SUB RANK TO DUNDEE, INTO AND ALONG P54, LEFT INTO AND ALONG P34-2, INTO P33 INTO VICTORIA STREET, RIGHT INTO SMITH			
12.19	2207GY2207GY00050416 - GRACE SUB TO VRYHEID FROM GRACE SUB RANK TO VRYHEID, INTO AND ALONG P54, RIGHT INTO A RANK AND RETURN,	AND ALO	NG P34-2, INTO KERK -CHURCH STREET, TO THE VRYHEID TAXI		
12.20	2207GY2207GY00050417 - GRACE SUB TO KINGSLEY FROM GRACE SUB RANK TO KINGSLEY, INTO AND ALONG P54 TO BLOODRIVER, LEFT INTO P34-2, INTO P33, LEFT INTO KINGSLEY, INTO AN APPROVED TAXI RANK AND RETURN.				
12.21	2207GY2207GY00050418 - GRACE SUB TO UTRECHT FROM GRACE SUB TAXI RANK, INTO AND ALONG P54, INTO R34 (P41), AND	PROCEE	D TO UTRECHT, LEFT INTO UTRECHT TAXI RANK AND RETURN.		
12.22	2207GY2207J510047659 - NQUTU TO NONDWENI FROM NQUTHU TAXI RANK TO NONDWENI TAXI RANK ALONG MAIN ROAD ( UP AND SETTING DOWN PASSENGERS EN ROUTE.	P36-2 AN	D RETURN ALONG THE FORWARD ROUTE IN REVERSE.(PICKING		
12.23	2207GY2207J510047669 - NQUTHU TO EMONDLO FROM NQUTHU TO EMONDLO TAXI RANK ALONG P54,TURN OFF AT MASON ROUTE AND RETURN ALONG THE FORWARD ROUTE IN REVERSE.	IDO CRO	SSING WHICH BECOMES R9 PICKING UP AND DROPPING OFF EN		
12.24	2207J52207J500047660 - NONDWENI TO VRYHEID FROM NONDWENI INTO ALONG P63-2,LEFT INTO R48(P59-4) AND PROCEED TO MONDLO - VRYHEID ROAD CROSSING WHICH IS R17, TURN LEFT INTO R34 AND PROCEED INTO AND ALONG EAST STREET,LEFT INTO CHURCH STREET AND TURN LEFT INTO VRYHEID TAXI RANK AND RETURN ALONG FORWARD ROUTE IN RESERVE.				



LGKZNG43-2023-JAN

1)	Application Number: APP0149422	2)	Gazette Number: LGKZNG43-2023-JAN
3)	Applicant: MS MADONDO ID NO. 9109116172081 Association: IXOPO & DISTRICT TAXI ASSOCIATION	4)	Applicant Address: BOX 836 IXOPO 3276
5)	Existing Licence Holder: NOT APPLICABLE ID NO. NOT APPLICABLE	6)	Existing Licence Holder Address: NOT APPLICABLE
7)	Type of application: NEW OPERATING LICENCE	8)	Operating Licence Number: NOTAVAILABLE
9)	Vehicle Type: MINIBUS	10)	1 X 14 (SEATED) + 0 (STANDING)
11)	Region: HARRY GWALA		
12.1	22069U22068T10051090 - IXOPO TO PIETERMARITZBURG		
	FROM IXOPO RANK, TURN RIGHT INTO P312 ROAD, TURN TO LEFT P5-2 RC RICHMOND, THORNVILLE INTO A LEXANDER ROAD, PIETERMARITZBURG TI TURN RIGHT INTO LANGALIBALELE (LONGMARKET) STREET, TURN LEFT IN TAXI RANK AND RETURN TO IXOPO USING THE SAME ROUTE.	JRN LEF	T DURBAN ROAD - CHIEF ALBERT LUTHULI (COMMERCIAL) STREET,
12.2	22069U22069U00051091 - IXOPO TO BLAZIUS STORE		
	FROM IXOPO TAXI RANK, TURN RIGHT INTO P 312, TURN LEFT TO P23-1 P/DROPPING OF PASSENGERS AND RETURN TO IXOPO TAXI RANK USING TH		
12.3	22069U22069U00051092 - IXOPO TO HIGHFLATS		
	FROM IXOPO TAXI RANK TURN RIGHT INTO P312 ROAD, AFTER 2KM TURN TURN LEFT INTO THE HIGHFLATS TAXI RANK. PICKING-UP AND DROPPING SAME ROUTE AS THE FORWARD ROUTE.	RIGHT IN OFF OF	ITO P 22-2 ROAD TO HIGHFLATS AND ABOUT 25KM FROM IXOPO PASSENGERS ALONG THE ROUTE. RETURN TO IXOPO USING THE
12.4	22069U22069U00051094 - IXOPO TO EMASAMINI		
	FROM IXOPO TAXI RANK RIGHT INTO P312 ROAD 1KM TURN LEFT INTO P23 ROAD P507 INTO P531 TO HELLA ROAD OR D166 SODO STORE OR D232 GC ALONG THE ROUTE. RETURN TO IXOPO USING THE SAME ROUTE		
12.5	22069U22069U00051095 - IXOPO TO HLANGANANI		
	FROM IXOPO TAXI RANK TURN RIGHT INTO P312 ROAD AFTER 1 KM TURN HLANGANANI,P507,P114,D295. PICKING AND DROPPING OF PASSENGERS		
12.6	22069U22069U00051096 - IXOPO TO LUFAFA		
	FROM IXOPO TAXI RANK TURN RIGHT INTO P23-1 ROAD AFTER 15KM TURI A3391 AND A3390 INTO LUFAFA. PICKING AND DROPPING PASSENGERS AL		
12.7	22069U22069U00051097 - IXOPO TO MADZIKANE		
	FROM IXOPO TAXI RANK TURN RIGHT INTO P312 ROAD AFTER 1KM TURN L P122 ROAD AND 6KM INTO P46 ROAD TO P8-3 ROAD TURN LEFT FROM P89 PASSENGERS), PROCEEDING INTO D141 ROAD TO MADZIKANE LOCATION. IXOPO USING THE SAME ROUTE AS FORWARD ROUTE.	ROAD IN	ITO CREIGHTON VILLAGE (PICKING AND DROPPING OF
12.8	22069U22069U00051098 - IXOPO TO MAHEHLE		
	FROM IXOPO TAXI RANK, TURN RIGHT INTO P312 ROAD AFTER 1KM TURN ROAD AFTER ABOUT 8KM ON P122 TURN LEFT INTO D380 ROAD 3KM TURN PASSENGERS ALONG THE ROUTE. RETURN TO IXOPO USING THE SAME R	I RIGHT I	
12.9	22069U22069U00051099 - IXOPO TO EMAZABEKWENI		
	IXOPO TO EMAZABEKWENI TURN RIGHT INTO P312 ROAD FROM P 312 ROAD ROAD ABOUT 8KM TURN RIGHT INTO A2350 ROAD OR LEFT INTO D960 ROAD IXOPO USING THE SAME ROUTE.		
12.10	22069U22069U00051100 - IXOPO TO NOKWEJA		
	FROM IXOPO TAXI RANK TURN LEFT INTO P312 ROAD TURN INTO P408 RC 10KM AND TURN LEFT INTO P112 ROAD, PROCEED ABOUT 10KM AND TUR PASSENGERS ALONG THE ROUTE. RETURN TO IXOPO USING THE SAME R	N LEFT II	
12.11	22069U22069U00051102 - IXOPO TO SANDANEZWE FARM		
	FROM IXOPO TAXI RANK, TURN RIGHT INTO P312 ROAD AND TURN LEFT IN INTO D818 TO SANDANEZWE FARM. NO PICKING AND DROPPING PASSENC		
12.12	22069U2206A010051101 - IXOPO TO RICHMOND FROM IXOPO TAXI RANK TURN RIGHT INTO P312 AFTER 1KM TURN LEFT IN PROCEED TO SHEPTONE STREET AND NELSON STREET TAXI RANKS. NO I IXOPO USING THE SAME ROUTE.		
12.13	22069U2206LS10051133 - IXOPO TAXI RANK TO DURBAN.		
	FROM IXOPO RANK, TURN RIGHT INTO P312 ROAD, TURN TO LEFT P5-2 RC THORNVILLE INTO DURBAN ROAD, INTO N3, PASS TOLLGATE, INTO OLD DI LEFT INTO WEST STREET, LEFT INTO BROOK STREET RANK 68B. OFFLOAD	JTCH RC	AD, LEFT INTO MARKET STREET, PASS BEREA RAILWAY STATION,
12.14	22069U3202D410051093 - IXOPO TO UMZIMKULU		
	FROM IXOPO TAXI RANK TURN THE LEFT INTO P312 ROAD AFTER 2KM TUF TUN LEFT INTO UMZIMKULU TAXI RANK. PICKING AND DROPPING OF PASS ROUTE		
	•		



LGKZNG43-2023-JAN

	Province of KwaZulu-Natal		REGION. ALL			
1)	Application Number: APP0149423	2)	Gazette Number: LGKZNG43-2023-JAN			
3)	Applicant: J.F DHLAMINI ID NO. 5804195387089 Association: MASIHAMBISANE BARA BUFFALO FLATS T.A	4)	Applicant Address: HOUSE NO M3010 WARD 29 MADADENI 2951			
5)	Existing Licence Holder: NOT APPLICABLE ID NO. NOT APPLICABLE	6)	Existing Licence Holder Address: NOT APPLICABLE			
7)	Type of application: NEW OPERATING LICENCE	8)	Operating Licence Number: LGKZN0103000895			
9)	Vehicle Type: MINIBUS	10)	1 X 15 (SEATED) + 0 (STANDING)			
11)	Region: AMAJUBA					
12.1	2202BQ1203D510189204 - NEWCASTLE TO SPRINGS.					
	FROM NEWCASTLE TAXI RANK LEFT VOORTREKKER STREET TURN STANDERTON, PROCEED TO BULFOUR TURN LEFT NIGEL TO SPRIN					
12.2	2100F57201BZ10189205 - NEWCASTLE TO BLOEMFONTEIN.					
	FROM NEWCASTLE TAXI RANK IN TERMINUS STREET LEFT VOORTREKKER TURN LEFT KIRKLAND STRET INTO ALLEN STREET LEFT INTO R34 TURN LEFT INTO R103 TURN RIGHT INTO R714 TURN LEFT INTO R26 CORNER OF OXFORD & GOLD STREET TO BETHLEHEM PROCEED TO WELKOM AND TURN TO BLOEMFONTEIN TAXI RANK AND RETURN.					
12.3	2202BQ2202DH10189188 - NEWCASTLE TO LADYSMITH.					
	FROM NEWCASTLE APPROVED TAXI RANK PROCEED ACROSS TERMINUS STREET ENTER VOORTREKKER STREET, TURN LEFT AT KIRKLAND STREET, TURN RIGHT ENTER ALLEN STREET TURN RIGHT TO N11 JOIN CRAWCHAW STREET, TURN LEFT ENTER LADYSMITH APPROVED TAXI RANK RETURN WITH THE SAME ROUTE TO NEWCASTLE.					
12.4	2202BQ2100H310189189 - NEWCASTLE TO PIETERMARITZBURG	2202BQ2100H310189189 - NEWCASTLE TO PIETERMARITZBURG				
	FROM NEWCASTLE APPROVED TAXI RANK PROCEED ACROSS TERM STREET, TURN RIGHT ENTER ALLEN STREET, TURN LEFT TO N11, TI INDUSTRIAL, TURN RIGHT TO PETERS ROAD TURN RIGHT TO COLEN PIETERMARITZBURG APPROVED TAXI RANK. RETURN WITH THE SAI	URN LEFT TO H NSO ROAD, ROA	ELPMEKKAR ROAD, TURN RIGHT TO PETERS ROAD THROUGH AD TURN RIGHT TO N3, TURN LEFT TO EAST STREET ENTER			
12.5	2202BQ7100OU10189198 - NEWCASTLE TO QWAQWA.					
	FROM NEWCSTLE APPROVED TAXI RANK, PROCEED ACROSS TERMINUS STREET INTO VOORTREKKER STREET, TURN LEFT TO KIRKLAND STREET, TURN RIGHT ENTER ALLEN STREET PROCEED STRAIGHT, TURN RIGHT TO N11 PASS LADYSMITH INTO N3 DROP OFF HARRISMITH AND STRAIGHT, TURN RIGHT TO N11 PASS LADYSMITH INTO N3 DROP OFF HARRISMITH AND PROCEED TO QWAQWA TAXI RANK AND RETURN WITH PASSENGERS VIA SAME ROUTE.NEWCASTLE.					
12.6	2207B52202BQ00189222 - MDAKANE TO NEWCASTLE.					
	FROM MDAKANE APPROVED TAXI RANK JOIN P38 ROAD PICK AND DROP KILKEEL, MFUNDWENI, FAIBREEZE JOIN P296 JOKIS, SPRINGBOK, NAAS FARM, KWARAMLAN, MAFAHLAWANE, UBUHLEBOMZINYATHI, TOP RANK P296, 42 COMPLEX OFFLOADING AND LOADING AT ALL POINTS, NINE MILES JOIN P483, CAVAN FARM PICK AND DROP PROCEED TO KWA MATHUKUZA TURN RIGHT ASIPHEPHE DRIVE. ENTER INDUSTRIAL AREA PASS N11 JOIN ALBERT STREET, TURN LEFT KIRKLAND STREET, TURN RIGHT VOORTREKKER ST, TURN LEFT TERMINUS ST ENTER TAXI RANK AND RETURN TO SUTHERLAND ST, TURN LEFT YORK ST OR HOSPITAL ST AND TURN RIGHT ALLEN STREET. RESCTRICTIONS? NO RESTRICTION TO AND FROM.					
12.7	220BG82202BQ10192394 - MDAKANE TO NEWCASTLE.					
	FROM MDAKANE TAXI RANK JOIN ROAD P272, ANNADALE MINE, ROC NTENDEKA, HAALBOOM, JOIN P296 NINE MILES JOIN P283, CAVAN F LEFT KIRKLAND STREET, TURN RIGHT VOORTREKKER ST, TURN LEI RESTRICTION NO RESTRICTION TO AND FROM. OFFLOADING AND L	ARM, KWAMATH FT TERMINUS S	HUKUZA JOIN N11 VIA EMMASOTSHENI ENTER ALLEN ST, TURN T ENTER APPROVED NEWCASTLE TAXI RANK AND RETURN.			



LGKZNG43-2023-JAN

T	A II II A ADDOLLOUS	2)	• " N I I I O/(7NO 40 0000 IAN)		
1)			Gazette Number: LGKZNG43-2023-JAN		
3)	Applicant: MS MADONDO ID NO. 9109116172081 Association: IXOPO & DISTRICT TAXI ASSOCIATION	4)	Applicant Address: P O BOX 836		
			3276		
5)	Existing Licence Holder: NOT APPLICABLE ID NO. NOT APPLICABLE	6)	Existing Licence Holder Address: NOT APPLICABLE		
7)	Type of application: NEW OPERATING LICENCE	8)	Operating Licence Number: NOTAVAILABLE		
9)	Vehicle Type: MINIBUS	10)	1 X 15 (SEATED) + 0 (STANDING)		
11)	Region: HARRY GWALA				
12.1	22069U22068T10051090 - IXOPO TO PIETERMARITZBURG				
	FROM IXOPO RANK, TURN RIGHT INTO P312 ROAD, TURN TO LEFT P5-2 ROARICHMOND, THORNVILLE INTO ALEXANDER ROAD, PIETERMARITZBURG TUTURN RIGHT INTO LANGALIBALELE (LONGMARKET) STREET, TURN LEFT INTAXI RANK AND RETURN TO IXOPO USING THE SAME ROUTE.	RN LEFT	DURBAN ROAD - CHIEF ALBERT LUTHULI (COMMERCIAL) STREET,		
12.2	22069U22069U00051091 - IXOPO TO BLAZIUS STORE				
	FROM IXOPO TAXI RANK, TURN RIGHT INTO P 312, TURN LEFT TO P23–1 PA: DROPPING OF PASSENGERS AND RETURN TO IXOPO TAXI RANK USING THI				
12.3	22069U22069U00051092 - IXOPO TO HIGHFLATS				
	FROM IXOPO TAXI RANK TURN RIGHT INTO P312 ROAD, AFTER 2KM TURN F TURN LEFT INTO THE HIGHFLATS TAXI RANK. PICKING-UP AND DROPPING ( SAME ROUTE AS THE FORWARD ROUTE.				
12.4	22069U22069U00051094 - IXOPO TO EMASAMINI				
	FROM IXOPO TAXI RANK RIGHT INTO P312 ROAD 1KM TURN LEFT INTO P23-ROAD P507 INTO P531 TO HELLA ROAD OR D166 SODO STORE OR D232 GO'ALONG THE ROUTE. RETURN TO IXOPO USING THE SAME ROUTE				
12.5	22069U22069U00051095 - IXOPO TO HLANGANANI				
	FROM IXOPO TAXI RANK TURN RIGHT INTO P312 ROAD AFTER 1 KM TURN LEFT INTO P23–1 ROAD AND ALTERNATIVE ROAD TO HLANGANANI,P507,P114,D295. PICKING AND DROPPING OF PASSENGERS ALONG THE ROUTE. RETURN ROUTE TO IXOPO USING THE SAME ROUTE.				
12.6	22069U22069U00051096 - IXOPO TO LUFAFA				
	FROM IXOPO TAXI RANK TURN RIGHT INTO P23-1 ROAD AFTER 15KM TURN A3391 AND A3390 INTO LUFAFA. PICKING AND DROPPING PASSENGERS ALG	RIGHT I	NTO D64 ROAD AND ALTERNATIVE ROAD INTO LUFAFA A3394, EROUTE. RETURN TO IXOPO IS THE SAME ROUTE.		
12.7	22069U22069U00051097 - IXOPO TO MADZIKANE				
	FROM IXOPO TAXI RANK TURN RIGHT INTO P312 ROAD AFTER 1KM TURN LI P122 ROAD AND 6KM INTO P46 ROAD TO P8-3 ROAD TURN LEFT FROM P89 I PASSENGERS), PROCEEDING INTO D141 ROAD TO MADZIKANE LOCATION. I IXOPO USING THE SAME ROUTE AS FORWARD ROUTE.	ROAD IN	TO CREIGHTON VILLAGE (PICKING AND DROPPING OF		
12.8	22069U22069U00051098 - IXOPO TO MAHEHLE				
	FROM IXOPO TAXI RANK, TURN RIGHT INTO P312 ROAD AFTER 1KM TURN L ROAD AFTER ABOUT 8KM ON P122 TURN LEFT INTO D380 ROAD 3KM TURN PASSENGERS ALONG THE ROUTE. RETURN TO IXOPO USING THE SAME RO	RIGHT IN			
12.9	22069U22069U00051099 - IXOPO TO EMAZABEKWENI				
	IXOPO TO EMAZABEKWENI TURN RIGHT INTO P312 ROAD FROM P 312 ROAI ROAD ABOUT 8KM TURN RIGHT INTO A2350 ROAD OR LEFT INTO D960 ROAI IXOPO USING THE SAME ROUTE.				
12.10	22069U22069U00051100 - IXOPO TO NOKWEJA				
	FROM IXOPO TAXI RANK TURN LEFT INTO P312 ROAD TURN INTO P408 RO/ 10KM AND TURN LEFT INTO P112 ROAD, PROCEED ABOUT 10KM AND TURN PASSENGERS ALONG THE ROUTE. RETURN TO IXOPO USING THE SAME RO	LEFT IN			
12.11	22069U22069U00051102 - IXOPO TO SANDANEZWE FARM				
	FROM IXOPO TAXI RANK, TURN RIGHT INTO P312 ROAD AND TURN LEFT IN INTO D818 TO SANDANEZWE FARM. NO PICKING AND DROPPING PASSENGI				
12.12	22069U2206A010051101 - IXOPO TO RICHMOND FROM IXOPO TAXI RANK TURN RIGHT INTO P312 AFTER 1KM TURN LEFT IN PROCEED TO SHEPTONE STREET AND NELSON STREET TAXI RANKS. NO P IXOPO USING THE SAME ROUTE.				
12.13	22069U2206LS10051133 - IXOPO TAXI RANK TO DURBAN.				
	FROM IXOPO RANK, TURN RIGHT INTO P312 ROAD, TURN TO LEFT P5-2 ROATHORNVILLE INTO DURBAN ROAD, INTO N3, PASS TOLLGATE, INTO OLD DULEFT INTO WEST STREET, LEFT INTO BROOK STREET RANK 68B. OFFLOAD	TCH RO	AD, LEFT INTO MARKET STREET, PASS BEREA RAILWAY STATION,		
12.14	22069U3202D410051093 - IXOPO TO UMZIMKULU				
	FROM IXOPO TAXI RANK TURN THE LEFT INTO P312 ROAD AFTER 2KM TURI TUN LEFT INTO UMZIMKULU TAXI RANK. PICKING AND DROPPING OF PASSE ROUTE				



12.8

# **GAZETTE**

LGKZNG43-2023-JAN

**REGION: ALL** 

	MARKUM	Province of KwaZulu-Natal		REGION. ALL
1)	Application Nur	nber: APP0149432	2)	Gazette Number: LGKZNG43-2023-JAN
3)	Applicant: BS M ID NO. 64090158 Association: UN		4)	Applicant Address: SISULU LOCATION UMZIMKULU 3297
5)	Existing Licence ID NO. NOT APP	e Holder: NOT APPLICABLE PLICABLE	6)	Existing Licence Holder Address: NOT APPLICABLE
7)	Type of applicat	tion: NEW OPERATING LICENCE	8)	Operating Licence Number: NOTAVAILABLE
9)	Vehicle Type: M	IINIBUS	10)	1 X 15 (SEATED) + 0 (STANDING)
11)	Region: HARRY	'GWALA		
12.1	CLYDESDALE P RIGHT TO RIET\ TURN LEFT AT N	ROCEED AND PASS IBISI TOWNSHIP PROCEED ANI /LEI TAXI RANK AND HOSPITAL THERE ARE DROP-C	D PASS RIETVLEI DFF AND PICK-UP CEED AND TURN	MKULU TAXI RANK TURN RIGHT JOIN R56 PROCEED AND PASS SECONDARY SENIOR SECONDARY SCHOOL PROCEED AND TURN S RETURN BACK AND TURN RIGHT JOIN R56 PROCEED ABND RIGHT JOIN MARCHISON STREET AND CROSS MASGRAVE ID RETURN ON THE SAME ROUTE.
12.2	PROCEED AND		<b>GQUMARHENI JU</b>	ICEED PASS CLYDSDALE J.S.S. PROCEED AND PASS IBISI/ SHIP CTION PROCEED AND TURN RIGHT JOIN R56, PASS WIMPY D TAXI RANK AND RETURN ON THE SAME ROUTE.
12.3	FROM UMZIMKU TURN RIGHT JO		PROCEED AND T	AND PASS IBISI TOWNSHIP,RIETVLEI LOCATION PROCEED AND TURN LEFT JOIN R56 PASS CEDAVILLE PROCEED AND TURN RIGHT TE.
12.4	FROM UMZIMKH JOIN ALEXANDE		ET PROCEED TUI	ASS RICHMOND PROCEED AND PASS THORNVILLE PROCEED AND RN RIGHT JOIN LANGALIBALELE STREET PROCEED TURN LEFT TURN ON THE SAME ROUTE.
12.5	UMZIMKHULU T. N3 PASS CAMPE ROAD PROCEEL	ERDOWN PASS MARIAN HILL TOLL PLAZA PROCEED D JOIN M31 OLD MAIN ROAD (DROP OFF) AND PROC	AND TURN LEFT CEED AND TURN F	OND PROCEED AND TURN RIGHT JOIN UMLAAS ROAD AND JOIN T TO M1 RICHMOND ROAD OFF RAMP TURN LEFT TO RICHMOND RIGHT TO CROMPTON ROAD TURN LEFT TO M13 PROCEED AND D AND TURN TO DURBAN THEATRE LANE TAXI RANK.
	JOIN N3 TAKE N	113 OFF RAMP PROCEED ON M13 TURN LEFT TO M3 DIN N3 PROCEED TURN RIGHT TO BEREA ROAD JOII	1 OLD MAIN ROA	R56 PASS IXOPO,PASS RICHMOND TURN RIGHT TO UMLAAS ROAD D (DROP OFF PROCEED AND TURN RIGHT TO CROMPTON TURN AND TURN LEFT TO BROOK ROAD AND TURN RIGHT TO DURBAN
		ASS CAMPER DOWN TURN LEFT TO UMLAAS ROAD		TO RUSSELL STREET TURN LEFT TO PINE STREET JOIN N3 PASS 56 PASS RICHMOND PASS IXOPO PROCEED TURN RIGHT TO
12.6	3100LL3100Ll10	047063 - UMZIMKULU - UMTATA		
	RIETVLEI LOCAT	TION AND HOSPITAL PROCEED AND TURN LEFT JOI	N N2 PASS MT. A DCEED PASS NOF	I PROCEED AND PASS IBISI LOCATION PROCEED AND PASS YLIFF PASS MT. FRERE. THERE ARE DROP OFFS, PASS QUMBU. RTH CREST CROSS UMTATA BRIDGE PROCEED AND TURN RIGHT. ITE.
12.7	3100LL3100LL00	0047956 - UMZIMKULU - RIETVLEI		
	PICK-UPS PASS KWAZULU AND MATUGULU BRI & PICK-UPS) PF PICKUPS) PROO & PICK-UPS) PR	STRAL HOEK BRANCH (DROP-OFF & PICK-UPS) PR SLOVAS (DROP-OFFS & PICK-UPS) PROCESS TO DL DGE,TO MLOZANA (DROP-OFFS & PICK-UPS) PROCE ROCEED & CROSS ELUCINGWENI BRIDGE TO KOKSI SEED TO KWANKOSI STOP (DROP-OFFS & PICK-UPS	OCEED TO ELUTI JZE & S.DAMOYI T EED AND CROSS HILL STOP (DROF E) PROCESS & PA I J.S.S. PROCEED	SDALE PASS MABHOLIDI BRANCH AND THERE ARE DROP-OFFS & HUMENI THERE ARE (DROP-OFFS & PICK UPS) PROCESS TO ITHERE ARE (DROP-OFFS & PICK-UPS) PROCEED AND CROSS BISI LOCATION TO ESIMPINTSHWEN! & ESIHLAHLENI (DROP-OFFS POFF & PICKUPS) PROCEED TO KWANKOSI STOP (DROP-OFF & S GRAVE YARD TO PHOLAPAK! & MAHOBE BRANCH (DROP-OFFS ) AND CROSS DONKERHOEK BRIDGE & PASS BRIDGE PASS
120	2100112100050	00470E4 EDOM HMZIMKUH H I TAVI DANK TUDN I EE	T IOIN DEC DOO	CEED AND DAKE CADIERDOOK STATION DROCEED AND DAKE AND

3100Ll3100O500047954 - FROM UMZIMKHULU TAXI RANK TURN LEFT JOIN R56 PROCEED AND PASS CARISBROOK STATION PROCEED AND PASS AND HOPEWELL BRANCH AND TURN LEFT JOIN MARGARET STREET PASS IXOPO HIGH SCHOOL PROCEED AND PASS KFC AND TURN RIGHT TO IXOPO TAXI RANK AND RETURN ONTHE ROUTE.

N.B:THERE ARE PICK-UPS AND DROP-OFFS ALONG THE WAY.



LGKZNG43-2023-JAN

1)	Application Number: APP0149433	2)	Gazette Number: LGKZNG43-2023-JAN	
3)	Applicant: ☐ PILLAY TAXI COMPANY PTY LTD ID NO. 2021/348406/07 Association: ISIPINGO SUBURBS AND CLAIRWOOD TRANSPORT ASSOCIATION	4)	Applicant Address: 37 PARDAY ROAD ISIPINGO RAIL DURBAN 4133	
5)	Existing Licence Holder: NOT APPLICABLE ID NO. NOT APPLICABLE	6)	Existing Licence Holder Address: NOT APPLICABLE	
7)	Type of application: NEW OPERATING LICENCE	8)	Operating Licence Number: LGKZN1103000090	
9)	Vehicle Type: MINIBUS	10)	1 X 15 (SEATED) + 0 (STANDING)	
11)	Region: NINGIZMU 1			
12.1	2209WC2202JH00051054 - ISIPINGO TO CLAIRWOOD ORIENT HILL FROM RANK IN ISIPINGO CBD PROCEEDING RIGHT INTO ALEXANDRA AVENUE, RIGHT INTO THOMAS AVENUE, RIGHT INTO CHURCH LANE, RIGHT INTO OLD MAIN ROAD, LEFT INTO ORIENT DRIVE, TURNING RIGHT INTO TANGERINE GROVE, LEFT ONTO STRAWBERRY AVENUE, LEFT INTO ORIENT DRIVE, RIGHT INTO CITRUS DRIVE, RIGHT INTO OLD MAIN ROAD RETURN TO RANK AS PER FORWARD ROUTE IN REVERSE.			
12.2	2 2209WC2209WC00051055 - ISIPINGO TO ALEXANDRA AVENUE LOTUS PARK FROM RANK IN ISIPINGO CBD PROCEEDING RIGHT INTO ALEXANDRA AVENUE, RIGHT INTO THOMAS AVENUE, RIGHT INTO CHURCH LANE, RIGHT ONTO OLD MAIN ROAD, RIGHT INTO LOTUS DRIVE, LEFT INTO COCOS AVENUE TURNING LEFT INTO LOTUS DRIVE PROCEEDING SOUTH, LEFT ONTO OLD MAIN ROAD AND RETURN BACK AS PER FORWARD ROUTE IN REVERSE.			
12.3	2209WC2209WC00051056 - POSTUM ROAD TO ISIPINGO POSTUM ROAD MALAGAZI FROM RANK IN ISIPINGO CBD PROCEEDING RIGHT INTO ALEXANDRA AVENUE, RIGHT INTO THOMAS AVENUE, RIGHT INTO CHURCH LANE, RIGHT INTO OLD MAIN ROAD, RIGHT INTO LOTUS DRIVE, TO THE RANK AT THE INTERSECTION WITH POSTUM ROAD AND RETURN ALONG LOTUS DRIVE INTO ROAD AND PROCEED TO ISIPINGO CBD TAXI RANK.			



# **GAZETTE**

LGKZNG43-2023-JAN

	Province of Kwazulu-Natal			
1)	Application Number: APP0149437	2)	Gazette Number: LGKZNG43-2023-JAN	
3)	Applicant: BS MPULO ID NO. 6409015534081 Association: UMZIMKHULU TAXI OWNERS ASSOCIATION	4)	Applicant Address: SISULU LOCATION UMZIMKULU 3297	
5)	Existing Licence Holder: NOT APPLICABLE ID NO. NOT APPLICABLE	6)	Existing Licence Holder Address: NOT APPLICABLE	
7)	Type of application: NEW OPERATING LICENCE	8)	Operating Licence Number: NOTAVAILABLE	
9)	Vehicle Type: MINIBUS	10)	1 X 15 (SEATED) + 0 (STANDING)	
11)	Region: HARRY GWALA			
12.1	3100LL21007710047955 - FROM UMZIMKULU TO DESTINATION :HARDING FROM UMZIMKULU TAXI RANK TURN RIGHT JOIN R56 PROCEED AND PASS CLYDESDALE PROCEED AND PASS IBISI TOWNSHIP PROCEED AND PASS RIETVLEI SECONDARY SENIOR SECONDARY SCHOOL PROCEED AND TURN RIGHT TO RIETVLEI TAXI RANK AND HOSPITAL THERE ARE DROP-OFF AND PICK-UPS RETURN BACK AND TURN RIGHT JOIN R56 PROCEED ABND TURN LEFT AT MAGALELA JOIN N2 DROP -OFF AND PICK-UPS PROCEED AND TURN RIGHT JOIN MARCHISON STREET AND CROSS MASGRAVE STREET PROCEED AND TURN LEFT JOIN FIELD STREET TO HARDING TAXI RANK AND RETURN ON THE SAME ROUTE.			
12.2	3100LL21009Z10047056 - FROM UMZIMKULU TAXI RANK TURN RIGHT JO PROCEED AND PASS RIETVLEI LOCATION PROCEED AND PASS NGQUI PROCEED AND JOIN HOPE STREET TURN RIGHT JOIN DOWER STREET	MARHENI JU	CTION PROCEED AND TURN RIGHT JOIN R56, PASS WIMPY	
12.3	3100LL2100D510047050 - UMZIMKULU TO MATATIELE FROM UMZIMKULU TAXI RANK TURN RIGHT JOIN R56 PASS CLYDESDALE PROCEED AND PASS IBISI TOWNSHIP, RIETVLEI LOCATION PROCEED AND TURN RIGHT JOIN R56 PASS WIMPY, PROCEED JOIN HOPE STREET PROCEED AND TURN LEFT JOIN R56 PASS CEDAVILLE PROCEED AND TURN RIGHT JOIN MARKET STREET TO MATATIELE TAXI RANK AND RETURN ON THE SAME ROUTE.			
12.4	3100LL22068T10047952 - UMZIMKULU - PIETERMARITZBURG			
	FROM UMZIMKHULU TAXI RANK TURN LEFT JOIN R56 PASS IXOPO PRO JOIN ALEXANDER PROCEED TURN LEFT JOIN CHIEF ALBERT STREET P JOIN BOSCHOF TURN LEFT TO SHOPRITE PIETERMARITZBURG TAXI RA	ROCEED TU	RN RIGHT JOIN LANGALIBALELE STREET PROCEED TURN LEFT	
12.5	3100LL2206LS10047062 - UMZIMKHULU TO DURBAN UMZIMKHULU TAXI RANK TURN LEFT JOIN R56 PROCEED PASS IXOPO I N3 PASS CAMPERDOWN PASS MARIAN HILL TOLL PLAZA PROCEED ANI ROAD PROCEED JOIN M31 OLD MAIN ROAD (DROP OFF) AND PROCEED TURN RIGHT TO BEREA ROAD JOIN WEST STREET AND TURN LEFT TO	D TURN LEF AND TURN	TTO M1 RICHMOND ROAD OFF RAMP TURN LEFT TO RICHMOND RIGHT TO CROMPTON ROAD TURN LEFT TO M13 PROCEED AND	
	PINETOWN ALTERNATIVE ROUTE:FROM UMZIMKULU TAXI RANK TURN RIGHT JOIN R56 PASS IXOPO,PASS RICHMOND TURN RIGHT TO UMLAAS F JOIN N3 TAKE M13 OFF RAMP PROCEED ON M13 TURN LEFT TO M31 OLD MAIN ROAD (DROP OFF PROCEED AND TURN RIGHT TO CROMPTON TU LEFT TO M13 JOIN N3 PROCEED TURN RIGHT TO BEREA ROAD JOIN WEST STREET AND TURN LEFT TO BROOK ROAD AND TURN RIGHT TO DURE THEATRE LANE TAXI RANK.			
	RETURN ROUTE:FROM THEATRE LANE TAXI RANK JOIN WEST STREET MARIAN HILL,PASS CAMPER DOWN TURN LEFT TO UMLAAS ROAD TURI UMZIMKHULU TAXI RANK.			
12.6	3100LL3100LI10047063 - UMZIMKULU - UMTATA			
	FROM UMZIMKULU TAXI RANK TURN RIGHT JOIN R56 PASS CLYDESDAI RIETVLEI LOCATION AND HOSPITAL PROCEED AND TURN LEFT JOIN N THERE ARE DROP OFFS PROCEED AND PASS TSOLO BRANCH PROCE JOIN EAGLE STREET TO UMTATA MAIN TAXI RANK AND RETURN ON TH	2 PASS MT. A ED PASS NOI	YLIFF PASS MT. FRERE. THERE ARE DROP OFFS, PASS QUMBU. RTH CREST CROSS UMTATA BRIDGE PROCEED AND TURN RIGHT.	
12.7	3100LL3100LL00047956 - UMZIMKULU - RIETVLEI			
	FROM UMZIMKHULU TAXI RANK TURN RIGHT JOIN R56 PROCEED AND R PICK-UPS PASS STRAL HOEK BRANCH (DROP-OFF & PICK-UPS) PROCE KWAZULU AND SLOVAS (DROP-OFFS & PICK-UPS) PROCESS TO DUZE & MATUGULU BRIDGE, TO MLOZANA (DROP-OFFS & PICK-UPS) PROCEED & & PICK-UPS) PROCEED & CROSS ELUCINGWENI BRIDGE TO KOKSHILL PICKUPS) PROCEED TO KWANKOSI STOP (DROP-OFFS & PICK-UPS) PR & PICK-UPS) PROCESS AND PASS KWANOBILA SCHOOL & RIETVLEI JS ERHAWUKA BRANCH TURN RIGHT TAXI RANK AND RETURN ON THE SA	ED TO ELUT & S.DAMOYI AND CROSS STOP (DROF OCESS & PA .S. PROCEEL	HUMENI THERE ARE (DROP-OFFS & PICK UPS) PROCESS TO THERE ARE (DROP-OFFS & PICK-UPS) PROCEED AND CROSS IBISI LOCATION TO ESIMPINTSHWENI & ESIHLAHLENI (DROP-OFFS P-OFF & PICKUPS) PROCEED TO KWANKOSI STOP (DROP-OFF & SS GRAVE YARD TO PHOLAPAKI & MAHOBE BRANCH (DROP-OFFS )	
12.8	3100LL31000500047954 - FROM UMZIMKHULU TAXI RANK TURN LEFT JOHOPEWELL BRANCH AND TURN LEFT JOHN MARGARET STREET PASS INTAXI RANK AND RETURN ONTHE ROUTE.  N.B:THERE ARE PICK-UPS AND DROP-OFFS ALONG THE WAY.			



LGKZNG43-2023-JAN

P122 ROAD AND 6KM INTO P46 ROAD TO P8-3 ROAD TURN LEFT FROM P89 ROAD INTO CREIGHTON VILLAGE (PICKING AND DR	ASS OUTSIDE (COMMERCIAL) STREET, ZI (SYMMONDS) CENTER  E, WITH PICKING & T 25KM FROM IXOPO N TO IXOPO USING THE			
5) Existing Licence Holder: NOT APPLICABLE 10 NO. NOT APPLICABLE  7) Type of application: NEW OPERATING LICENCE 8) Operating Licence Number: NOTAVA 9) Vehicle Type: MINIBUS 10) 1 X 15 (SEATED) + 0 (STANDING) 11) Region: HARRY GWALA 12.1 12.1 22069U22068T10051090 - IXOPO TO PIETERMARITZBURG FROM IXOPO RANK, TURN RIGHT INTO P312 ROAD, TURN TO LEFT P5-2 ROAD (R 56) CROSSING UMKOMAS RIVER BRIDGE: PARICHMOND, THORNVILLE INTO ALEXANDER ROAD, PIETERMARITZBURG TURN LEFT DURBAN ROAD. CHIEF ALBERT LUTHULI: TURN RIGHT INTO LANGALIBBA ELE (LONGMARKET) STREET; TURN LEFT INTO BOSHOFF STREET, INTO PROFESSOR NYEMBEZ TAXI RANK AND RETURN TO IXOPO USING THE SAME ROUTE. 12.2 22069U22069U00051091 - IXOPO TO BLAZIUS STORE FROM IXOPO TAXI, RANK, TURN RIGHT INTO P312, TURN LEFT TO P23-1 PASSING DONNYBROOK VILLAGE TO BLAZIUS STORE DROPPING OF PASSENGERS AND RETURN TO IXOPO TAXI RANK USING THE SAME ROUTE. 12.3 22069U22069U00051092 - IXOPO TO HIGHFLATS FROM IXOPO TAXI RANK TURN RIGHT INTO P312 ROAD, AFTER 2KM TURN RIGHT INTO P 22-2 ROAD TO HIGHFLATS AND ABOUT TURN LEFT INTO THE HIGHFLATS TAXI RANK. PICKING-UP AND DROPPING OFF OF PASSENGERS ALONG THE ROUTE. RETURN SAME ROUTE AS THE PORWARD ROUTE.  12.4 22069U22069U00051094 - IXOPO TO EMASAMINI FROM IXOPO TAXI RANK RIGHT INTO P312 ROAD ISM TURN LEFT INTO P23-1 ROAD ABOUT 25KM TURN RIGHT INTO P14 ROA ROAD P507 INTO P531 TO HELLA ROAD OR D 106 SODO STORE OR D232 GOYINTABA KRALL EMASAMINI, PICKING AND DROPPING OFF OF PASSENGERS ALONG THE ROUTE. RETURN TO IXOPO USING THE SAME ROUTE  12.5 22069U22069U00051094 - IXOPO TO EMASAMINI FROM IXOPO TAXI RANK TURN RIGHT INTO P312 ROAD ISM TURN LEFT INTO P23-1 ROAD ABOUT 25KM TURN RIGHT INTO P14 ROA ROAD P507 INTO P531 TO HELLA ROAD OR D 106 SODO STORE OR D232 GOYINTABA KRALL EMASAMINI, PICKING AND DROPPING OF PASSENGERS ALONG THE ROUTE. RETURN TO IXOPO USING THE SAME ROUTE  12.6 22069U22069U00051094 - IXOPO TO HIGHER SAME ROUTE  12.7 22069U22069U00051095 - IXOPO TO HIGHER SAME ROUTE  12.8 PROM IXOPO TAXI RANK TURN RIGHT INTO P312 ROAD AFTER 15KM TURN R	ASS OUTSIDE (COMMERCIAL) STREET, ZI (SYMMONDS) CENTER  E, WITH PICKING & T 25KM FROM IXOPO N TO IXOPO USING THE			
9) Vehicle Type: MINIBUS 10) 1 X 15 (SEATED) + 0 (STANDING) 11) Region: HARRY GWALA 12.1 22069U22068T10051090 - IXOPO TO PIETERMARITZBURG FROM IXOPO RANK, TURN RIGHT INTO P312 ROAD, TURN TO LEFT P5-2 ROAD (R 56) CROSSING UMKOMAAS RIVER BRIDGE; PARICHMOND, THORNVILLE INTO ALEXANDER ROAD, PIETERMARITZBURG TURN LEFT DURBAN ROAD - CHIEF ALBERT LUTHULI TURN RIGHT INTO LANGALIBALELE (LONGMARKET) STREET, TURN LEFT INTO BOSHOFF STREET, INTO PROFESSOR NYEMBEZ TAXI RANK AND RETURN TO LXOPO USING THE SAME ROUTE. 12.2 22069U22069U00051091 - IXOPO TO BLAZIUS STORE FROM IXOPO TAXI RANK, TURN RIGHT INTO P312, TURN LEFT TO P23-1 PASSING DONNYBROOK VILLAGE TO BLAZIUS STORE DROPPING OF PASSENGERS AND RETURN TO IXOPO TAXI RANK USING THE SAME ROUTE. 12.3 22069U22069U00051092 - IXOPO TO HIGHFLATS FROM IXOPO TAXI RANK TURN RIGHT INTO P312 ROAD, AFTER 2KM TURN RIGHT INTO P 22-2 ROAD TO HIGHFLATS AND ABOUT TURN LEFT INTO THE HIGHFLATS TAXI RANK. PICKING-UP AND DROPPING OFF OF PASSENGERS ALONG THE ROUTE. RETURN SAME ROUTE AS THE FORWARD ROUTE. 12.4 22069U22069U00051094 - IXOPO TO EMASAMINI FROM IXOPO TAXI RANK RIGHT INTO P312 ROAD 1KM TURN LEFT INTO P23-1 ROAD ABOUT 25KM TURN RIGHT INTO P114 ROA ROAD P507 INTO P531 TO HELLA ROAD OR D166 SODO STORE OR D232 GOYINTABA KRALL EMASAMINI. PICKING AND DROPPING ALONG THE ROUTE. RETURN TO IXOPO USING THE SAME ROUTE 12.5 22069U22069U00051095 - IXOPO TO HANGANANI FROM IXOPO TAXI RANK TURN RIGHT INTO P312 ROAD AFTER 1 KM TURN LEFT INTO P23-1 ROAD AND ALTERNATIVE ROAD TO HANGANANI,P507,P114,D295. PICKING AND DROPPING OF PASSENGERS ALONG THE ROUTE. RETURN ROUTE TO IXOPO USIN A3931 AND A3390 INTO LUFAFA. PICKING AND DROPPING PASSENGERS ALONG THE ROUTE. RETURN TO IXOPO USIN A3391 AND A3390 INTO LUFAFA. PICKING AND DROPPING PASSENGERS ALONG THE ROUTE. RETURN TO IXOPO USIN A3391 AND A3390 INTO LUFAFA. PICKING AND DROPPING PASSENGERS ALONG THE ROUTE. RETURN TO IXOPO USIN PIES ROAD AND BKM INTO P46 ROAD TO MADZIKANE FROM IXOPO TAXI RANK TURN RIGHT INTO P312 ROAD AFTER 15KM TURN LEFT INTO D231 ROAD ABOUT 30	ASS OUTSIDE (COMMERCIAL) STREET, ZI (SYMMONDS) CENTER  E, WITH PICKING & T 25KM FROM IXOPO N TO IXOPO USING THE			
11.) Region: HARRY GWALA  12.1 22069U22068T10051090 - IXOPO TO PIETERMARITZBURG FROM IXOPO RANK, TURN RIGHT INTO P312 ROAD, TURN TO LEFT P5-2 ROAD (R 56) CROSSING UMKOMAAS RIVER BRIDGE; P, RICHMOND, THORNVILLE INTO ALEXANDER ROAD, PIETERMARITZBURG TURN LEFT DURBAN ROAD - CHIEF ALBERT LUTHULLI TURN RIGHT INTO LANGALIBALELE (LONGMARIKET) STREET, TURN LEFT INTO BOSHOFF STREET, INTO PROFESSOR NYEMBEZ TAXI RANK AND RETURN TO IXOPO USING THE SAME ROUTE.  12.2 22069U22069U00051091 - IXOPO TO BLAZIUS STORE FROM IXOPO TAXI RANK, TURN RIGHT INTO P 312, TURN LEFT TO P23–1 PASSING DONNYBROOK VILLAGE TO BLAZIUS STORE DROPPING OF PASSENGERS AND RETURN TO IXOPO TAXI RANK USING THE SAME ROUTE.  12.3 22069U22069U00051092 - IXOPO TO HIGHFLATS FROM IXOPO TAXI RANK TURN RIGHT INTO P312 ROAD, AFTER 2KM TURN RIGHT INTO P 22-2 ROAD TO HIGHFLATS AND ABOUT TURN LEFT INTO THE HIGHFLATS TAXI RANK. PICKING-UP AND DROPPING OFF OF PASSENGERS ALONG THE ROUTE. RETURN SAME ROUTE AS THE FORWARD ROUTE.  12.4 22069U22069U00051094 - IXOPO TO EMASAMINI FROM IXOPO TAXI RANK RIGHT INTO P312 ROAD IKM TURN LEFT INTO P23–1 ROAD ABOUT 25KM TURN RIGHT INTO P114 ROA ROAD P507 INTO P531 TO HELLA ROAD OR D166 SODD STORE OR D232 GOYINTABA KRALL EMASAMINI. PICKING AND DROPPIN ALONG THE ROUTE. RETURN TO IXOPO USING THE SAME ROUTE  12.5 22069U22069U00051095 - IXOPO TO HARDANANI FROM IXOPO TAXI RANK TURN RIGHT INTO P312 ROAD AFTER 1 KM TURN LEFT INTO P23–1 ROAD AND ALTERNATIVE ROAD TH HLANGANANI,P507,P114,D295. PICKING AND DROPPING OF PASSENGERS ALONG THE ROUTE. RETURN TO IXOPO USING THE SAME ROUTE  12.6 22069U22069U00051095 - IXOPO TO LUFAFA FROM IXOPO TAXI RANK TURN RIGHT INTO P312 ROAD AFTER 1 KM TURN LEFT INTO D23-1 ROAD AND ALTERNATIVE ROAD IT HLANGANANI,P507,P114,D295. PICKING AND DROPPING OF PASSENGERS ALONG THE ROUTE. RETURN TO IXOPO USIN A3391 AND A3390 INTO LUFAFA. PICKING AND DROPPING PASSENGERS ALONG THE ROUTE. RETURN TO IXOPO IS THE SAME FROM IXOPO TAXI RANK TURN RIGHT INTO P312 ROAD AFTER 1 KM TURN LEFT INTO D231 ROAD ABOUT 30KM ON THE P231 RC P122	(COMMERCIAL) STREET, ZI (SYMMONDS) CENTER  E, WITH PICKING & T 25KM FROM IXOPO N TO IXOPO USING THE			
12.1 22069U22068T10051090 · IXOPO TO PIETERMARITZBURG FROM IXOPO RANK, TURN RIGHT INTO P312 ROAD, PIETERMARITZBURG TURN LEFT DURBAN ROAD · CHIEF ALBERT LUTHULI I TURN RIGHT INTO LANGALIBALELE (LONGMARKET) STREET, TURN LEFT INTO BOSHOFF STREET, INTO PROFESSOR NYEMBEZ TAXI RANK AND RETURN TO IXOPO USING THE SAME ROUTE.  12.2 22069U22069U00051091 · IXOPO TO BLAZIUS STORE FROM IXOPO TAXI RANK, TURN RIGHT INTO P 312, TURN LEFT TO P23–1 PASSING DONNYBROOK VILLAGE TO BLAZIUS STORE DROPPING OF PASSENGERS AND RETURN TO IXOPO TAXI RANK USING THE SAME ROUTE.  12.3 22069U22069U00051092 · IXOPO TO HIGHFLATS FROM IXOPO TAXI RANK TURN RIGHT INTO P312 ROAD, AFTER 2KM TURN RIGHT INTO P 22-2 ROAD TO HIGHFLATS AND ABOUT TURN LEFT INTO THE HIGHFLATS TAXI RANK. PICKING-UP AND DROPPING OFF OF PASSENGERS ALONG THE ROUTE. RETURN SAME ROUTE AS THE FORWARD ROUTE.  12.4 22069U22069U00051094 · IXOPO TO EMASAMINI FROM IXOPO TAXI RANK RIGHT INTO P312 ROAD 1KM TURN LEFT INTO P23–1 ROAD ABOUT 25KM TURN RIGHT INTO P114 ROA ROAD P507 INTO P531 TO HELLA ROAD OR D166 SODO STORE OR D232 GOYINTABA KRALL EMASAMINI. PICKING AND DROPPING OFF PASSENGERS ALONG THE ROUTE. RETURN TO IXOPO USING THE SAME ROUTE  12.5 22069U22069U00051095 · IXOPO TO HLANGANANI FROM IXOPO TAXI RANK TURN RIGHT INTO P312 ROAD 1KM TURN LEFT INTO P23–1 ROAD ABOUT 25KM TURN RIGHT INTO P114 ROA ROAD P507 INTO P531 TO HELLA ROAD OR D166 SODO STORE OR D232 GOYINTABA KRALL EMASAMINI. PICKING AND DROPPING OFF PASSENGERS ALONG THE ROUTE. RETURN ROUTE TO IXOPO USING THE SAME ROUTE  12.5 22069U22069U00051095 · IXOPO TO HLANGANANI FROM IXOPO TAXI RANK TURN RIGHT INTO P312 ROAD AFTER 1 KM TURN RIGHT INTO D64 ROAD AND ALTERNATIVE ROAD TO HLANGANANI,P507,P114,D295. PICKING AND DROPPING OFF PASSENGERS ALONG THE ROUTE. RETURN TO IXOPO USING THE SAME P122 ROAD AND 6KM INTO P46 ROAD TO P63 ROAD TURN LEFT FROM P59 ROAD INTO CREIGHTON VILLAGE (PICKING AND DROPPING PASSENGERS). PROCEEDING INTO D141 ROAD TO MADZIKANE FROM IXOPO TAXI RANK TURN RIGHT INTO P312 ROAD AFTER 16KM TURN RIGHT INTO P231 ROAD	(COMMERCIAL) STREET, ZI (SYMMONDS) CENTER  E, WITH PICKING & T 25KM FROM IXOPO N TO IXOPO USING THE			
FROM IXOPO RANK, TURN RIGHT INTO P312 ROAD, TURN TO LEFT P5-2 ROAD (R 56) CROSSING UMKOMAAS RIVER BRIDGE; P4 RICHMOND, THORNVILLE INTO ALEXANDER ROAD, PIETERMARITZBURG TURN LEFT DURBAN ROAD - CHIEF ALBERT LUTHULI TURN RIGHT INTO LANGALBIALELE (LONGMARKET) STREET, TURN LEFT INTO BOSHOFF STREET, INTO PROFESSOR NYEMBEZ TAXI RANK AND RETURN TO IXOPO USING THE SAME ROUTE.  2206991220699100051091 - IXOPO TO BLAZIUS STORE FROM IXOPO TAXI RANK, TURN RIGHT INTO P 312, TURN LEFT TO P23–1 PASSING DONNYBROOK VILLAGE TO BLAZIUS STORE DROPPING OF PASSENGERS AND RETURN TO IXOPO TAXI RANK USING THE SAME ROUTE.  12.3 22069122069100051092 - IXOPO TO HIGHFLATS FROM IXOPO TAXI RANK TURN RIGHT INTO P312 ROAD, AFTER 2KM TURN RIGHT INTO P 22-2 ROAD TO HIGHFLATS AND ABOUT TURN LEFT INTO THE HIGHFLATS TAXI RANK. PICKING-UP AND DROPPING OFF OF PASSENGERS ALONG THE ROUTE. RETURN SAME ROUTE AS THE FORWARD ROUTE.  12.4 22069122069100051094 - IXOPO TO EMASAMINI FROM IXOPO TAXI RANK RIGHT INTO P312 ROAD 1KM TURN LEFT INTO P23–1 ROAD ABOUT 25KM TURN RIGHT INTO P114 ROA ROAD P507 INTO P531 TO HELLA ROAD OR D166 SODO STORE OR D232 GOYINTABA KRALL EMASAMINI. PICKING AND DROPPIL ALONG THE ROUTE. RETURN TO IXOPO USING THE SAME ROUTE  12.5 22069122069100051095 - IXOPO TO HLANGANANI FROM IXOPO TAXI RANK TURN RIGHT INTO P312 ROAD AFTER 1 KM TURN LEFT INTO P23–1 ROAD AND ALTERNATIVE ROAD TO HLANGANANI,P507,P114,D295. PICKING AND DROPPING OF PASSENGERS ALONG THE ROUTE. RETURN ROUTE TO IXOPO USIN AS391 AND A3390 INTO LUFAFA. PICKING AND DROPPING OF PASSENGERS ALONG THE ROUTE. RETURN TO IXOPO IS THE SAME FROM IXOPO TAXI RANK TURN RIGHT INTO P32-1 ROAD AFTER 1 KM TURN LEFT INTO P23-1 ROAD AND ALTERNATIVE ROAD IT P122 ROAD AFTER 1 KM TURN LEFT INTO P331 ROAD AND ALTERNATIVE ROAD IT P122 ROAD AFTER 1 KM TURN LEFT INTO P331 ROAD AND ALTERNATIVE ROAD IT P122 ROAD AFTER 1 KM TURN LEFT INTO P331 ROAD AND ALTERNATIVE ROAD IT P122 ROAD AFTER ABOUT 30KM ON THE P231 RC P122 ROAD AND BKM INTO P46 ROAD TO P8-3 ROAD TURN LEFT FROM P89 ROAD INTO CREIGHTON VILLAGE (PICK	(COMMERCIAL) STREET, ZI (SYMMONDS) CENTER  E, WITH PICKING & T 25KM FROM IXOPO N TO IXOPO USING THE			
RICHMOND, THORNVILLE INTO ALEXANDER ROAD, PIETERMARITZBURG TURN LEFT DURBAN ROAD. CHIEF ALBERT LUTHULI, TURN RIGHT INTO LANGALIBALELE (LONGMARKET) STREET, TURN LEFT INTO BOSHOFF STREET, INTO PROFESSOR NYEMBEZ TAXI RANK AND RETURN TO IXOPO USING THE SAME ROUTE.  22069U22069U0051091 - IXOPO TO BLAZIUS STORE FROM IXOPO TAXI RANK, TURN RIGHT INTO P 312, TURN LEFT TO P23–1 PASSING DONNYBROOK VILLAGE TO BLAZIUS STORE DROPPING OF PASSENGERS AND RETURN TO IXOPO TAXI RANK USING THE SAME ROUTE.  12.3 22069U22069U00051092 - IXOPO TO HIGHFLATS FROM IXOPO TAXI RANK TURN RIGHT INTO P 312 ROAD, AFTER 2KM TURN RIGHT INTO P 22-2 ROAD TO HIGHFLATS AND ABOUT TURN LEFT INTO THE HIGHFLATS TAXI RANK, PICKING-UP AND DROPPING OFF OF PASSENGERS ALONG THE ROUTE. RETURN SAME ROUTE AS THE FORWARD ROUTE.  12.4 22069U22069U00051094 - IXOPO TO EMASAMINI FROM IXOPO TAXI RANK RIGHT INTO P312 ROAD 1KM TURN LEFT INTO P23–1 ROAD ABOUT 25KM TURN RIGHT INTO P114 ROA ROAD P507 INTO P531 TO HELLA ROAD OR D 166 SODO STORE OR D232 GOYINTABA KRALL EMASAMINI. PICKING AND DROPPIL ALONG THE ROUTE. RETURN TO IXOPO USING THE SAME ROUTE  12.5 22069U22069U00051095 - IXOPO TO HLANGANANI FROM IXOPO TAXI RANK TURN RIGHT INTO P312 ROAD AFTER 1 KM TURN LEFT INTO P23–1 ROAD AND ALTERNATIVE ROAD TO HLANGANANI, P507,P114,D295. PICKING AND DROPPING OF PASSENGERS ALONG THE ROUTE. RETURN ROUTE TO IXOPO USIN AS390 INTO LUFAFA. PICKING AND DROPPING PASSENGERS ALONG THE ROUTE. RETURN TO IXOPO IS THE SAME FROM IXOPO TAXI RANK TURN RIGHT INTO P23–1 ROAD AFTER 15KM TURN RIGHT INTO D64 ROAD AND ALTERNATIVE ROAD IT HLANGANANI, P507,P114,D295. PICKING AND DROPPING PASSENGERS ALONG THE ROUTE. RETURN TO IXOPO IS THE SAME FROM IXOPO TAXI RANK TURN RIGHT INTO P312 ROAD AFTER 15KM TURN RIGHT INTO D64 ROAD AND ALTERNATIVE ROAD IT P22 ROAD AND BKM INTO P46 ROAD TO P8-3 ROAD AND LEFT FROM P89 ROAD INTO CREIGHTON VILLAGE (PICKING AND DROPPING PASSENGERS), PROCEEDING INTO D141 ROAD TO MADZIKANE LOCATION. PICKING AND DROPPING PASSNGERS ALONG THE IXOPO USING THE SAME ROUTE AS FORWARD ROUTE.	(COMMERCIAL) STREET, ZI (SYMMONDS) CENTER  E, WITH PICKING & T 25KM FROM IXOPO N TO IXOPO USING THE			
FROM IXOPO TAXI RANK, TURN RIGHT INTO P 312, TURN LEFT TO P23–1 PASSING DONNYBROOK VILLAGE TO BLAZIUS STORE DROPPING OF PASSENGERS AND RETURN TO IXOPO TAXI RANK USING THE SAME ROUTE.  12.3 22069U22069U00051092 - IXOPO TO HIGHFLATS  FROM IXOPO TAXI RANK TURN RIGHT INTO P312 ROAD, AFTER 2KM TURN RIGHT INTO P 22-2 ROAD TO HIGHFLATS AND ABOUT TURN LEFT INTO THE HIGHFLATS TAXI RANK. PICKING-UP AND DROPPING OFF OF PASSENGERS ALONG THE ROUTE. RETURN SAME ROUTE AS THE FORWARD ROUTE.  12.4 22069U22069U00051094 - IXOPO TO EMASAMINI  FROM IXOPO TAXI RANK RIGHT INTO P312 ROAD 1KM TURN LEFT INTO P23–1 ROAD ABOUT 25KM TURN RIGHT INTO P114 ROAD ROAD P507 INTO P531 TO HELLA ROAD OR D166 SODD STORE OR D232 GOYINTABA KRALL EMASAMINI. PICKING AND DROPPIL ALONG THE ROUTE. RETURN TO IXOPO USING THE SAME ROUTE  12.5 22069U22069U00051095 - IXOPO TO HLANGANANI  FROM IXOPO TAXI RANK TURN RIGHT INTO P312 ROAD AFTER 1 KM TURN LEFT INTO P23–1 ROAD AND ALTERNATIVE ROAD TO HLANGANANI,P507,P114,D295. PICKING AND DROPPING OF PASSENGERS ALONG THE ROUTE. RETURN ROUTE TO IXOPO USIN A3391 AND A3390 INTO LUFAFA. PICKING AND DROPPING PASSENGERS ALONG THE ROUTE. RETURN TO IXOPO IS THE SAME  12.7 22069U22069U00051097 - IXOPO TO MADZIKANE  FROM IXOPO TAXI RANK TURN RIGHT INTO P312 ROAD AFTER 1 KM TURN RIGHT INTO D231 ROAD ABOUT 30KM ON THE P231 ROAD AND 6KM INTO P46 ROAD TO P8-3 ROAD TURN LEFT FROM P89 ROAD INTO CREIGHTON VILLAGE (PICKING AND DROPPING PASSENGERS), PROCEEDING INTO D141 ROAD TO MADZIKANE LOCATION. PICKING AND DROPPING PASSENGERS ALONG THE IXOPO USING THE SAME ROUTE AS FORWARD ROUTE.  12.8 22069U22069U00051098 - IXOPO TO MAHEHLE FROM IXOPO TAXI RANK, TURN RIGHT INTO P312 ROAD AFTER 1 KM TURN LEFT INTO P2311 ROAD ABOUT 30KM ON THE P231 ROAD AND SKM INTO P46 ROAD TO P8-3 ROAD TURN LEFT FROM P89 ROAD INTO CREIGHTON VILLAGE (PICKING AND DROPPING PASSENGERS), PROCEEDING INTO D141 ROAD TO MADZIKANE LOCATION. PICKING AND DROPPING PASSENGERS ALONG THE IXOPO TAXI RANK, TURN RIGHT INTO P312 ROAD AFTER 1 KM TURN LEFT INTO D2321 ROAD AND AFTER ABOUT	T 25KM FROM IXOPO N TO IXOPO USING THE			
DROPPING OF PASSENGERS AND RETURN TO IXÓPO TAXI RANK USING THE SAME ROUTE.  12.3 22069U22069U00051092 - IXOPO TO HIGHFLATS  FROM IXOPO TAXI RANK TURN RIGHT INTO P312 ROAD, AFTER 2KM TURN RIGHT INTO P 22-2 ROAD TO HIGHFLATS AND ABOUT TURN LEFT INTO THE HIGHFLATS TAXI RANK. PICKING-UP AND DROPPING OFF OF PASSENGERS ALONG THE ROUTE. RETURN SAME ROUTE AS THE FORWARD ROUTE.  12.4 22069U22069U00051094 - IXOPO TO EMASAMINI  FROM IXOPO TAXI RANK RIGHT INTO P312 ROAD 1KM TURN LEFT INTO P23-1 ROAD ABOUT 25KM TURN RIGHT INTO P114 ROA ROAD P507 INTO P531 TO HELLA ROAD OR D166 SODO STORE OR D232 GOYINTABA KRALL EMASAMINI. PICKING AND DROPPIN ALONG THE ROUTE. RETURN TO IXOPO USING THE SAME ROUTE  12.5 22069U22069U00051095 - IXOPO TO HLANGANANI  FROM IXOPO TAXI RANK TURN RIGHT INTO P312 ROAD AFTER 1 KM TURN LEFT INTO P23-1 ROAD AND ALTERNATIVE ROAD TO HLANGANANI,P507,P114,D295. PICKING AND DROPPING OF PASSENGERS ALONG THE ROUTE. RETURN ROUTE TO IXOPO USIN A3391 INTO LUFAFA. PICKING AND DROPPING PASSENGERS ALONG THE ROUTE. RETURN TO IXOPO IS THE SAME  12.7 22069U22069U00051097 - IXOPO TO MADZIKANE  FROM IXOPO TAXI RANK TURN RIGHT INTO P23-1 ROAD AFTER 15KM TURN RIGHT INTO D44 ROAD AND ALTERNATIVE ROAD IN A3391 INTO LUFAFA. PICKING AND DROPPING PASSENGERS ALONG THE ROUTE. RETURN TO IXOPO IS THE SAME  12.7 22069U22069U00051097 - IXOPO TO MADZIKANE  FROM IXOPO TAXI RANK TURN RIGHT INTO P312 ROAD AFTER 15KM TURN RIGHT INTO P231 ROAD ABOUT 30KM ON THE P231 ROAD AND 6KM INTO P48 ROAD TO P8-3 ROAD TURN LEFT FROM P89 ROAD INTO CREIGHTON VILLAGE (PICKING AND DRO PASSENGERS), PROCEEDING INTO D141 ROAD TO MADZIKANE LOCATION. PICKING AND DROPPING PASSENGERS ALONG THE SAME ROUTE AS FORWARD ROUTE.  12.8 22069U22069U00051098 - IXOPO TO MAHEHLE  FROM IXOPO TAXI RANK, TURN RIGHT INTO P312 ROAD AFTER 1KM TURN RIGHT INTO P2311 ROAD AMD AFTER ABOUT 30KM TURN RIGHT INTO D224 ROAD TO MAHEHLE. PICKING ND ROAD AFTER ABOUT 38KM ON P122 TURN LEFT INTO D380 ROAD 35KM TURN RIGHT INTO D724 ROAD TO MAHEHLE. PICKING ND ROAD AFTER ABOUT 38KM ON P122 TURN LEF	T 25KM FROM IXOPO N TO IXOPO USING THE			
FROM IXOPO TAXI RANK TURN RIGHT INTO P312 ROAD, AFTER 2KM TURN RIGHT INTO P 22-2 ROAD TO HIGHFLATS AND ABOUT TURN LEFT INTO THE HIGHFLATS TAXI RANK. PICKING-UP AND DROPPING OFF OF PASSENGERS ALONG THE ROUTE. RETURN SAME ROUTE AS THE FORWARD ROUTE.  12.4 22069U22069U20051094 - IXOPO TO EMASAMINI  FROM IXOPO TAXI RANK RIGHT INTO P312 ROAD 1KM TURN LEFT INTO P23–1 ROAD ABOUT 25KM TURN RIGHT INTO P114 ROA ROAD P507 INTO P531 TO HELLA ROAD OR D166 SODO STORE OR D232 GOYINTABA KRALL EMASAMINI. PICKING AND DROPPII ALONG THE ROUTE. RETURN TO IXOPO USING THE SAME ROUTE  12.5 22069U22069U00051095 - IXOPO TO HLANGANANI  FROM IXOPO TAXI RANK TURN RIGHT INTO P312 ROAD AFTER 1 KM TURN LEFT INTO P23–1 ROAD AND ALTERNATIVE ROAD TO HLANGANANI,P507,P114,D295. PICKING AND DROPPING OF PASSENGERS ALONG THE ROUTE. RETURN ROUTE TO IXOPO USIN 22069U22069U00051096 - IXOPO TO LUFAFA  FROM IXOPO TAXI RANK TURN RIGHT INTO P23–1 ROAD AFTER 15KM TURN RIGHT INTO D64 ROAD AND ALTERNATIVE ROAD IN A3391 AND A3390 INTO LUFAFA. PICKING AND DROPPING PASSENGERS ALONG THE ROUTE. RETURN TO IXOPO IS THE SAME  12.7 22069U22069U00051097 - IXOPO TO MADZIKANE  FROM IXOPO TAXI RANK TURN RIGHT INTO P312 ROAD AFTER 1KM TURN LEFT INTO P231 ROAD ABOUT 30KM ON THE P231 ROAD AND 6KM INTO P46 ROAD TO P8-3 ROAD TURN LEFT FROM P89 ROAD INTO CREIGHTON VILLAGE (PICKING AND DROPPING PASSENGERS), PROCEEDING INTO D411 ROAD TO MADZIKANE LOCATION. PICKING AND DROPPING PASSNGERS ALONG THE IXOPO USING THE SAME ROUTE AS FORWARD ROUTE.  12.8 22069U22069U00051098 - IXOPO TO MAHEHLE  FROM IXOPO TAXI RANK, TURN RIGHT INTO P312 ROAD AFTER 1KM TURN LEFT INTO P23?1 ROAD AND AFTER ABOUT 30KM TURO AFTER ABOUT 30KM TURN RIGHT INTO D724 ROAD TO MAHEHLE. PICKING ND ROAD AFTER ABOUT 30KM TURN RIGHT INTO D724 ROAD TO MAHEHLE. PICKING ND ROAD AFTER ABOUT 30KM TURN RIGHT INTO D724 ROAD TO MAHEHLE. PICKING ND ROAD AFTER ABOUT 30KM TURN RIGHT INTO D724 ROAD TO MAHEHLE. PICKING ND	N TO IXOPO USING THE			
TURN LEFT INTO THE HIGHFLATS TAXI RANK. PICKING-UP AND DROPPING OFF OF PASSENGERS ALONG THE ROUTE. RETURN SAME ROUTE AS THE FORWARD ROUTE.  12.4 22069U22069U00051094 - IXOPO TO EMASAMINI  FROM IXOPO TAXI RANK RIGHT INTO P312 ROAD 1KM TURN LEFT INTO P23–1 ROAD ABOUT 25KM TURN RIGHT INTO P114 ROA ROAD P507 INTO P531 TO HELLA ROAD OR D166 SODO STORE OR D232 GOYINTABA KRALL EMASAMINI. PICKING AND DROPPII ALONG THE ROUTE. RETURN TO IXOPO USING THE SAME ROUTE  12.5 22069U22069U00051095 - IXOPO TO HLANGANANI  FROM IXOPO TAXI RANK TURN RIGHT INTO P312 ROAD AFTER 1 KM TURN LEFT INTO P23–1 ROAD AND ALTERNATIVE ROAD TO HLANGANANI, P507,P114,D295. PICKING AND DROPPING OF PASSENGERS ALONG THE ROUTE. RETURN ROUTE TO IXOPO USIN A3391 AND A3390 INTO LUFAFA.  FROM IXOPO TAXI RANK TURN RIGHT INTO P23–1 ROAD AFTER 15KM TURN RIGHT INTO D64 ROAD AND ALTERNATIVE ROAD IN A3391 AND A3390 INTO LUFAFA. PICKING AND DROPPING PASSENGERS ALONG THE ROUTE. RETURN TO IXOPO IS THE SAME  12.7 22069U22069U00051097 - IXOPO TO MADZIKANE  FROM IXOPO TAXI RANK TURN RIGHT INTO P312 ROAD AFTER 16KM TURN LEFT INTO P231 ROAD ABOUT 30KM ON THE P231 ROAD AND 6KM INTO P46 ROAD TO P8-3 ROAD TURN LEFT FROM P89 ROAD INTO CREIGHTON VILLAGE (PICKING AND DR PASSENGERS), PROCEEDING INTO D141 ROAD TO MADZIKANE LOCATION. PICKING AND DROPPING PASSNGERS ALONG THE SAME ROUTE AS FORWARD ROUTE.  12.8 22069U22069U00051098 - IXOPO TO MAHEHLE  FROM IXOPO TAXI RANK, TURN RIGHT INTO P312 ROAD AFTER 1KM TURN LEFT INTO P23?1 ROADAMD AFTER ABOUT 30KM TURN RIGHT INTO D724 ROAD TO MAHEHLE. PICKING ND ROAD AFTER ABOUT 30KM TURN RIGHT INTO D724 ROAD TO MAHEHLE. PICKING ND ROAD AFTER ABOUT 30KM TURN RIGHT INTO D724 ROAD TO MAHEHLE. PICKING ND ROAD AFTER ABOUT 30KM TURN RIGHT INTO D724 ROAD TO MAHEHLE. PICKING ND	N TO IXOPO USING THE			
FROM IXOPO TAXI RANK RIGHT INTO P312 ROAD 1KM TURN LEFT INTO P23–1 ROAD ABOUT 25KM TURN RIGHT INTO P114 ROAD ROAD P507 INTO P531 TO HELLA ROAD OR D166 SODO STORE OR D232 GOYINTABA KRALL EMASAMINI. PICKING AND DROPPII ALONG THE ROUTE. RETURN TO IXOPO USING THE SAME ROUTE  12.5  22069U22069U00051095 - IXOPO TO HLANGANANI  FROM IXOPO TAXI RANK TURN RIGHT INTO P312 ROAD AFTER 1 KM TURN LEFT INTO P23–1 ROAD AND ALTERNATIVE ROAD TO HLANGANANI,P507,P114,D295. PICKING AND DROPPING OF PASSENGERS ALONG THE ROUTE. RETURN ROUTE TO IXOPO USIN  12.6  22069U22069U00051096 - IXOPO TO LUFAFA  FROM IXOPO TAXI RANK TURN RIGHT INTO P23–1 ROAD AFTER 15KM TURN RIGHT INTO D64 ROAD AND ALTERNATIVE ROAD IT A3391 AND A3390 INTO LUFAFA. PICKING AND DROPPING PASSENGERS ALONG THE ROUTE. RETURN TO IXOPO IS THE SAME  12.7  22069U22069U00051097 - IXOPO TO MADZIKANE  FROM IXOPO TAXI RANK TURN RIGHT INTO P312 ROAD AFTER 1KM TURN LEFT INTO P231 ROAD ABOUT 30KM ON THE P231 ROAD PASSENGERS), PROCEEDING INTO D141 ROAD TO MADZIKANE LOCATION. PICKING AND DROPPING PASSNGERS ALONG THE IXOPO USING THE SAME ROUTE AS FORWARD ROUTE.  12.8  22069U22069U00051098 - IXOPO TO MAHEHLE  FROM IXOPO TAXI RANK, TURN RIGHT INTO P312 ROAD AFTER 1KM TURN LEFT INTO P23?1 ROADAMD AFTER ABOUT 30KM TURN RIGHT INTO D724 ROAD TO MAHEHLE. PICKING ND ROAD AFTER ABOUT 30KM TURN RIGHT INTO D724 ROAD TO MAHEHLE. PICKING ND ROAD AFTER ABOUT 30KM TURN RIGHT INTO D724 ROAD TO MAHEHLE. PICKING ND ROAD AFTER ABOUT 30KM TURN RIGHT INTO D724 ROAD TO MAHEHLE. PICKING ND ROAD AFTER ABOUT 30KM TURN RIGHT INTO D724 ROAD TO MAHEHLE. PICKING ND ROAD AFTER ABOUT 30KM TURN RIGHT INTO D724 ROAD TO MAHEHLE. PICKING ND ROAD AFTER ABOUT 30KM TURN RIGHT INTO D724 ROAD TO MAHEHLE. PICKING ND ROAD AFTER ABOUT 30KM TURN RIGHT INTO D724 ROAD TO MAHEHLE. PICKING ND ROAD AFTER ABOUT 30KM TURN RIGHT INTO D724 ROAD TO MAHEHLE. PICKING ND ROAD AFTER ABOUT 30KM TURN RIGHT INTO D724 ROAD TO MAHEHLE. PICKING ND ROAD AFTER ABOUT 30KM TURN RIGHT INTO D724 ROAD TO MAHEHLE. PICKING ND ROAD TURN RIGHT INTO D724 ROAD				
ROAD P507 INTO P531 TO HELLA ROAD OR D166 SODO STORE OR D232 GOYINTABA KRALL EMASAMINI. PICKING AND DROPPII ALONG THE ROUTE. RETURN TO IXOPO USING THE SAME ROUTE  12.5 22069U22069U00051095 - IXOPO TO HLANGANANI FROM IXOPO TAXI RANK TURN RIGHT INTO P312 ROAD AFTER 1 KM TURN LEFT INTO P23–1 ROAD AND ALTERNATIVE ROAD TO HLANGANANI,P507,P114,D295. PICKING AND DROPPING OF PASSENGERS ALONG THE ROUTE. RETURN ROUTE TO IXOPO USIN 12.6 22069U22069U00051096 - IXOPO TO LUFAFA FROM IXOPO TAXI RANK TURN RIGHT INTO P23–1 ROAD AFTER 15KM TURN RIGHT INTO D64 ROAD AND ALTERNATIVE ROAD II A3391 AND A3390 INTO LUFAFA. PICKING AND DROPPING PASSENGERS ALONG THE ROUTE. RETURN TO IXOPO IS THE SAME  12.7 22069U22069U00051097 - IXOPO TO MADZIKANE FROM IXOPO TAXI RANK TURN RIGHT INTO P312 ROAD AFTER 1KM TURN LEFT INTO P231 ROAD ABOUT 30KM ON THE P231 RC P122 ROAD AND 6KM INTO P46 ROAD TO P8-3 ROAD TURN LEFT FROM P89 ROAD INTO CREIGHTON VILLAGE (PICKING AND DR PASSENGERS), PROCEEDING INTO D141 ROAD TO MADZIKANE LOCATION. PICKING AND DROPPING PASSNGERS ALONG THE IXOPO USING THE SAME ROUTE AS FORWARD ROUTE.  12.8 22069U22069U00051098 - IXOPO TO MAHEHLE FROM IXOPO TAXI RANK, TURN RIGHT INTO P312 ROAD AFTER 1KM TURN LEFT INTO P23?1 ROADAMD AFTER ABOUT 30KM TUROAD AFTER ABOUT 8KM ON P122 TURN LEFT INTO D380 ROAD 3KM TURN RIGHT INTO D724 ROAD TO MAHEHLE. PICKING ND				
FROM IXOPO TAXI RANK TURN RIGHT INTO P312 ROAD AFTER 1 KM TURN LEFT INTO P23–1 ROAD AND ALTERNATIVE ROAD TO HLANGANANI,P507,P114,D295. PICKING AND DROPPING OF PASSENGERS ALONG THE ROUTE. RETURN ROUTE TO IXOPO USIN 22069U22069U00051096 - IXOPO TO LUFAFA  FROM IXOPO TAXI RANK TURN RIGHT INTO P23–1 ROAD AFTER 15KM TURN RIGHT INTO D64 ROAD AND ALTERNATIVE ROAD II A3391 AND A3390 INTO LUFAFA. PICKING AND DROPPING PASSENGERS ALONG THE ROUTE. RETURN TO IXOPO IS THE SAME 22069U22069U00051097 - IXOPO TO MADZIKANE  FROM IXOPO TAXI RANK TURN RIGHT INTO P312 ROAD AFTER 1KM TURN LEFT INTO P231 ROAD ABOUT 30KM ON THE P231 RC P122 ROAD AND 6KM INTO P46 ROAD TO P8-3 ROAD TURN LEFT FROM P89 ROAD INTO CREIGHTON VILLAGE (PICKING AND DR PASSENGERS), PROCEEDING INTO D141 ROAD TO MADZIKANE LOCATION. PICKING AND DROPPING PASSNGERS ALONG THE IXOPO USING THE SAME ROUTE AS FORWARD ROUTE.  12.8 22069U22069U00051098 - IXOPO TO MAHEHLE  FROM IXOPO TAXI RANK, TURN RIGHT INTO P312 ROAD AFTER 1KM TURN LEFT INTO P23?1 ROADAMD AFTER ABOUT 30KM TUROAD AFTER				
HLANGANANI,P507,P114,D295. PICKING AND DROPPING OF PASSENGERS ALONG THE ROUTE. RETURN ROUTE TO IXOPO USIN  12.6  22069U22069U00051096 - IXOPO TO LUFAFA  FROM IXOPO TAXI RANK TURN RIGHT INTO P23–1 ROAD AFTER 15KM TURN RIGHT INTO D64 ROAD AND ALTERNATIVE ROAD II A3391 AND A3390 INTO LUFAFA. PICKING AND DROPPING PASSENGERS ALONG THE ROUTE. RETURN TO IXOPO IS THE SAME  12.7  22069U22069U00051097 - IXOPO TO MADZIKANE  FROM IXOPO TAXI RANK TURN RIGHT INTO P312 ROAD AFTER 1KM TURN LEFT INTO P231 ROAD ABOUT 30KM ON THE P231 RO P122 ROAD AND 6KM INTO P46 ROAD TO P8-3 ROAD TURN LEFT FROM P89 ROAD INTO CREIGHTON VILLAGE (PICKING AND DR PASSENGERS), PROCEEDING INTO D141 ROAD TO MADZIKANE LOCATION. PICKING AND DROPPING PASSNGERS ALONG THE IXOPO USING THE SAME ROUTE AS FORWARD ROUTE.  12.8  22069U22069U00051098 - IXOPO TO MAHEHLE  FROM IXOPO TAXI RANK, TURN RIGHT INTO P312 ROAD AFTER 1KM TURN LEFT INTO P23?1 ROADAMD AFTER ABOUT 30KM TU ROAD AFTER ABOUT 8KM ON P122 TURN LEFT INTO D380 ROAD 3KM TURN RIGHT INTO D724 ROAD TO MAHEHLE. PICKING ND				
FROM IXOPO TAXI RANK TURN RIGHT INTO P23–1 ROAD AFTER 15KM TURN RIGHT INTO D64 ROAD AND ALTERNATIVE ROAD II A3391 AND A3390 INTO LUFAFA. PICKING AND DROPPING PASSENGERS ALONG THE ROUTE. RETURN TO IXOPO IS THE SAME  12.7 22069U22069U00051097 - IXOPO TO MADZIKANE  FROM IXOPO TAXI RANK TURN RIGHT INTO P312 ROAD AFTER 1KM TURN LEFT INTO P231 ROAD ABOUT 30KM ON THE P231 RC P122 ROAD AND 6KM INTO P46 ROAD TO P8-3 ROAD TURN LEFT FROM P89 ROAD INTO CREIGHTON VILLAGE (PICKING AND DR PASSENGERS), PROCEEDING INTO D141 ROAD TO MADZIKANE LOCATION. PICKING AND DROPPING PASSNGERS ALONG THE IXOPO USING THE SAME ROUTE AS FORWARD ROUTE.  12.8 22069U22069U00051098 - IXOPO TO MAHEHLE  FROM IXOPO TAXI RANK, TURN RIGHT INTO P312 ROAD AFTER 1KM TURN LEFT INTO P23?1 ROADAMD AFTER ABOUT 30KM TUROAD AFTER ABOUT 3				
A3391 AND A3390 INTO LUFAFA. PICKING AND DROPPING PASSENGERS ALONG THE ROUTE. RETURN TO IXOPO IS THE SAME  12.7  22069U22069U00051097 - IXOPO TO MADZIKANE  FROM IXOPO TAXI RANK TURN RIGHT INTO P312 ROAD AFTER 1KM TURN LEFT INTO P231 ROAD ABOUT 30KM ON THE P231 RO P122 ROAD AND 6KM INTO P46 ROAD TO P8-3 ROAD TURN LEFT FROM P89 ROAD INTO CREIGHTON VILLAGE (PICKING AND DR PASSENGERS), PROCEEDING INTO D141 ROAD TO MADZIKANE LOCATION. PICKING AND DROPPING PASSNGERS ALONG THE IXOPO USING THE SAME ROUTE AS FORWARD ROUTE.  12.8  22069U22069U00051098 - IXOPO TO MAHEHLE  FROM IXOPO TAXI RANK, TURN RIGHT INTO P312 ROAD AFTER 1KM TURN LEFT INTO P23?1 ROADAMD AFTER ABOUT 30KM TUROAD				
FROM IXOPO TAXI RANK TURN RIGHT INTO P312 ROAD AFTER 1KM TURN LEFT INTO P231 ROAD ABOUT 30KM ON THE P231 RO P122 ROAD AND 6KM INTO P46 ROAD TO P8-3 ROAD TURN LEFT FROM P89 ROAD INTO CREIGHTON VILLAGE (PICKING AND DR PASSENGERS), PROCEEDING INTO D141 ROAD TO MADZIKANE LOCATION. PICKING AND DROPPING PASSINGERS ALONG THE IXOPO USING THE SAME ROUTE AS FORWARD ROUTE.  12.8  22069U22069U00051098 - IXOPO TO MAHEHLE FROM IXOPO TAXI RANK, TURN RIGHT INTO P312 ROAD AFTER 1KM TURN LEFT INTO P23?1 ROADAMD AFTER ABOUT 30KM TU ROAD AFTER ABOUT 8KM ON P122 TURN LEFT INTO D380 ROAD 3KM TURN RIGHT INTO D724 ROAD TO MAHEHLE. PICKING ND	NTO LUFAFA A3394, ROUTE.			
P122 ROAD AND 6KM INTO P46 ROAD TO P8-3 ROAD TURN LEFT FROM P89 ROAD INTO CREIGHTON VILLAGE (PICKING AND DR PASSENGERS), PROCEEDING INTO D141 ROAD TO MADZIKANE LOCATION. PICKING AND DROPPING PASSNGERS ALONG THE IXOPO USING THE SAME ROUTE AS FORWARD ROUTE.  12.8 22069U22069U00051098 - IXOPO TO MAHEHLE FROM IXOPO TAXI RANK, TURN RIGHT INTO P312 ROAD AFTER 1KM TURN LEFT INTO P23?1 ROADAMD AFTER ABOUT 30KM TU ROAD AFTER ABOUT 8KM ON P122 TURN LEFT INTO D380 ROAD 3KM TURN RIGHT INTO D724 ROAD TO MAHEHLE. PICKING ND				
FROM IXOPO TAXI RANK, TURN RIGHT INTO P312 ROAD AFTER 1KM TURN LEFT INTO P23?1 ROADAMD AFTER ABOUT 30KM TU ROAD AFTER ABOUT 8KM ON P122 TURN LEFT INTO D380 ROAD 3KM TURN RIGHT INTO D724 ROAD TO MAHEHLE. PICKING ND	FROM IXOPO TAXI RANK TURN RIGHT INTO P312 ROAD AFTER 1KM TURN LEFT INTO P231 ROAD ABOUT 30KM ON THE P231 ROAD TURN LEFT INTO P122 ROAD AND 6KM INTO P46 ROAD TO P8-3 ROAD TURN LEFT FROM P89 ROAD INTO CREIGHTON VILLAGE (PICKING AND DROPPING OF PASSENGERS), PROCEEDING INTO D141 ROAD TO MADZIKANE LOCATION. PICKING AND DROPPING PASSNGERS ALONG THE ROUTE. RETURN TO IXOPO USING THE SAME ROUTE AS FORWARD ROUTE.			
ROAD AFTER ABOUT 8KM ON P122 TURN LEFT INTO D380 ROAD 3KM TURN RIGHT INTO D724 ROAD TO MAHEHLE. PICKING ND				
I FASSENGERS ALONG THE NOUTE. NETUNIN TO IXOFO USING THE SAME ROUTE.	JRN LEFT INTO P122 DROPPING OF			
12.9 22069U22069U00051099 - IXOPO TO EMAZABEKWENI				
IXOPO TO EMAZABEKWENI TURN RIGHT INTO P312 ROAD FROM P 312 ROAD TURN RIGHT INTO P222 ROAD ABOUT 20KM TURN ROAD ABOUT 8KM TURN RIGHT INTO A2350 ROAD OR LEFT INTO D960 ROAD.PICKING AND DROPPING PASSENGERS ALONG T IXOPO USING THE SAME ROUTE.	NRIGHT INTO P112 HE ROUTE. RETUN TO			
12.10 22069U22069U00051100 - IXOPO TO NOKWEJA				
FROM IXOPO TAXI RANK TURN LEFT INTO P312 ROAD TURN INTO P408 ROAD ABOUT 3KM TO THE P5 ROAD TURN RIGHT AND 10KM AND TURN LEFT INTO P112 ROAD, PROCEED ABOUT 10KM AND TURN LEFT INTO D310 AND D309 ROAD TO NOKWEJA. PI PASSENGERS ALONG THE ROUTE. RETURN TO IXOPO USING THE SAME ROUTE.				
12.11 22069U22069U00051102 - IXOPO TO SANDANEZWE FARM				
FROM IXOPO TAXI RANK, TURN RIGHT INTO P312 ROAD AND TURN LEFT INTO P23-1 ROAD ABOUT 40KM TURN RIGHT INTO D3. INTO D818 TO SANDANEZWE FARM. NO PICKING AND DROPPING PASSENGERS ALONG THE ROUTE. RETURN TO IXOPO USING				
12.12 22069U2206A010051101 - IXOPO TO RICHMOND FROM IXOPO TAXI RANK TURN RIGHT INTO P312 AFTER 1KM TURN LEFT INTO R56 CROSSING UMKOMAAS RIVER BRIDGE INTO PROCEED TO SHEPTONE STREET AND NELSON STREET TAXI RANKS. NO PICKING AND DROPPING PASSENGERS ALONG THE IXOPO USING THE SAME ROUTE.				
12.13 22069U2206LS10051133 - IXOPO TAXI RANK TO DURBAN.				
FROM IXOPO RANK, TURN RIGHT INTO P312 ROAD, TURN TO LEFT P5-2 ROAD (R 56) CROSSING UMKOMAAS RIVER BRIDGE; PATHORNVILLE INTO DURBAN ROAD, INTO N3, PASS TOLLGATE, INTO OLD DUTCH ROAD, LEFT INTO MARKET STREET, PASS BEFLEFT INTO WEST STREET, LEFT INTO BROOK STREET RANK 68B. OFFLOAD LOAD AND RETURN ALONG FORWARD ROUTE IN R	REA RAILWAY STATION,			
12.14 22069U3202D410051093 - IXOPO TO UMZIMKULU				
FROM IXOPO TAXI RANK TURN THE LEFT INTO P312 ROAD AFTER 2KM TURN INTO P408 ROAD AND TURN RIGHT INTO P5–1 RO TUN LEFT INTO UMZIMKULU TAXI RANK. PICKING AND DROPPING OF PASSENGERS ALONG THE ROUTE. RETURN ROUTE TO IX ROUTE				



LGKZNG43-2023-JAN

**REGION: ALL** 

1) Application Number: APP0149442

3) Applicant: TB MTETWA ID NO. 8904205547081

ID NO. 8904205547081
Association: ZAMOKUHLE TAXI ASSOCIATION (PAULPIETERS)

5) Existing Licence Holder: DE MTETWA

ID NO. 6312010602087

Vehicle Type: MINIBUS

2) Gazette Number: LGKZNG43-2023-JAN

4) Applicant Address: P.O BOX 1382 PAULPIETERSBURG

6) Existing Licence Holder Address:

PO BOX 85

PAULPIETERSBURG

3180

Type of application: NORMAL TRANSFER 8) Operating Licence Number: LGKZN0303000600

10) 1 X 15 (SEATED) + 0 (STANDING)

11) Region: UTHUKELA

7)

9)

12.1 2100GN11008Z10053002 - PAULPIETTERSBURG TO JOHANNESBURG

FROM PAULPIETTERSBURG TAXI RANK TURN RIGHT TO KRUGER STREET, TURN LEFT TO JOUBERT STREET, TURN RIGHT TO MARK STREET, INTO R33, PIET RETIEF TAXI RANK AND DROP PASSENGERS, TURN TO N2 FROM R33, PASS KERK STREET, PIET RETIEF TO ERMELO AND DROP PASSENGERS, TURN TO DAY FROM R33, PASS KERK STREET, PIET RETIEF TO ERMELO AND DROP PASSENGERS, N2 FROM ERMELO, TURN RIGHT TO BONDER STREET, TURN LEFT INTO WEDGE WOOD LANE, TURN RIGHT INTO SLUITEN STREET, TURN LEFT INTO JOUBERT STREET, RIGHT INTO ENNIS STREET, PASS ERMELO TAXI RANK AND DROP PASSENGERS, LEFT INTO OOSTHUIZEN STREET, RIGHT INTO BETHAL AT ROAD N17, FROM BETHAL TAXI RANK AND DROP PASSENGERS, GO STRAIGHT WITH INTO DANWAL STREET, TURN RIGHT AND TAKE THE N17 TO TRICHARD, FROM TRICHARD AND DROP PASSENGERS, GO STRAIGHT WITH VOORTREKKER STREETAND USING THE N17 GO TO KINGROSS TAXI RANK AND DROP PASSENGERS, FROM KINGROSS TAXI RANK USE THE MAIN ROAD AND GO STRAIGHT TO LEANDRA TAXI RANK AND DROP PASSENGERS USING THE N17 FROM LEANDRA USE NORDA STREET AND GO STRAIGHT TO SPRINGS TAXI RANK AND DROP PASSENGERS WITH THE R29 AND PASS DEVON, FROM SPRINGS USING THE ERMELO ROAD, GO STRAIGHT TO THE R29, TURN RIGHT WITH R29, INTO PAUL KRUGER STREET AND THEN GO STRAIGHT TO BENONI USING THE R29, TURN LEFT TO MAIN REEF ROAD, TURN RIGHT TO BOAD, TURN RIGHT TO BOAD, TURN RIGHT TO BOAD, TURN RIGHT TO BOAD, TURN LEFT TO LUTON ROAD TO BENONI TAXI RANK, DROP AND PICK PASSENGERS, FROM BENONI TAXI RANK, TURN RIGHT TO BURMINGHAM ROAD, LEFT TO THE M56, LINCOLN ROAD, LEFT INTO COMMISSION STREET TO GERMISTON TAXI RANK, AND DROP PASSENGERS, FROM GERMISTON TAXI RANK, GO STRAIGHT, RAND ROAD, TURN RIGHT TO JACK STREET, LEFT INTO THE M2 TO JOHANNESBURG, GO STRAIGHT ON THE M2 TO JOHANNESBURG, GO STRAIGHT ON THE M2 TO JOHANNESBURG, GO STRAIGHT TO NOORD AND CLAIM TAXI RANK, DROP AND PICK PASSENGERS, FROM GERMISTON TAXI RANK, DROP AND PICK PASSENGERS, TROM GERMISTON TAXI RANK, GO STRAIGHT TO NOORD AND CLAIM TAXI RANK, DROP AND PICK PASSENGERS, FROM GERMISTON TAXI RANK, GO STRAIGHT TO NOORD AND CLAIM TAXI RANK,

CONTINUES ON PAGE 258 OF BOOK 4

Printed by and obtainable from the Government Printer, Bosman Street, Private Bag X85, Pretoria, 0001. Contact Centre Tel: 012-748 6200. eMail: info.egazette@gpw.gov.za Publications: Tel: (012) 748 6053, 748 6061, 748 6065



# KwaZulu-Natal Province KwaZulu-Natal Province Isifundazwe saKwaZulu-Natali

# Provincial Gazette • Provinsiale Koerant • Igazethi Yesifundazwe

(Registered at the post office as a newspaper) • (As 'n nuusblad by die poskantoor geregistreer) (Irejistiwee njengephephandaba eposihhovisi)

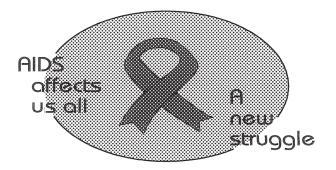
Vol: 17

### **PIETERMARITZBURG**

23 FEBRUARY 2023 23 FEBRUARIE 2023 No: 2513

# Part 4 of 4

# We all have the power to prevent AIDS



Prevention is the cure

AIDS HEWUNE

0800 012 322

DEPARTMENT OF HEALTH

N.B. The Government Printing Works will not be held responsible for the quality of "Hard Copies" or "Electronic Files" submitted for publication purposes







LGKZNG43-2023-JAN

**REGION: ALL** 

Gazette Number: LGKZNG43-2023-JAN

**Existing Licence Holder Address:** 

1 X 15 (SEATED) + 0 (STANDING)

Applicant Address:

NOT APPLICABLE

RIVATE BAG V9986 LADYSMITH

Application Number: APP0149444 1)

3) Applicant: V SIBISI

ID NO. 5407305427082 Association: KLIPRIVER TAXI ASSOCIATION

Existing Licence Holder: NOT APPLICABLE 5)

**ID NO.** NOT APPLICABLE

Type of application: NEW OPERATING LICENCE 8) Operating Licence Number: LGKZN0303001177

2202DH2202DH00051140 - FROM KLIPRIVER TAXI RANK TO POINTS WITHIN THE PROVINCE OF KWAZULU-NATAL ONLY. NO PICKING UP OR SETTING

2)

4)

6)

Vehicle Type: MINIBUS 9)

11)

7)

12.1

10) Region: UTHUKELA

DOWN OF PASSENGERS EN ROUTE. 2202DH2100BF00051107 - EZAKHENI E SECTION TO PIETERS INDUSTRIAL AREA. 12.2

FROM SECTION E SUPERMARKET, CHIEF LUTHULI STREET TURN LEFT INTO MOSES MABIDA STREET ALONG MOSES MABIDA STREET, ALONG MOSES MADIBA, TURN RIGHT INTO RHOLIHLANHLA ROAD, ALONG RHOLIHLANHLA INTO PIETERS INDUSTRIAL AREA.

ROM SECTION E SUPERMARKET, CHIEF ALBERT LUTHULI STREET, TURN RIGHT INTO MOSES MADIBA STREET, ALONG MOSES MADIBA STREET,

TURN LEFT INTO P333 ROAD, ALONG P333 ROAD, INTO PIETERS INDUSTRIAL AREA

2202DH2202DH00053442 - EZAKHENI TO LADYSMITH/LYELL STREET TAXI RANK ROUTE ONE
A INBOUND: FROM EZAKHENI TAXI RANK AT SHAKA STREET,ALONG SHAKA STREET TURN INTO P325 LOAD AND OFFLOAD,ALONG P325 TURN LEFT
INTO HELPMEKAAR ROAD LOAD AND OFFLOAD INTO DANSKRAAL LOAD AND OFFLOAD,ALONG HELPMEKAAR ROAD TURN LEFT INTO NEWCASTLE
ROAD,TURN LEFT INTO THOMPSON ROAD INTO ILLING ROAD LOAD AND OFFLOAD ALONG ILLING ROAD TURN RIGHT INTO ALFRED STREET TURN
LEFT INTO CRAWSHAW ROAD INTO LYEEL STREET,TURNRIGHT INTO LYELL STREET TAXI RANK OR PROCEED ALONG ALFRED STREET,TURN LEFT 12.3 INTO MURCHISON STREET OFFLOAD ALONG MURCHISON TURN LEFT INTO KING STREET TURN LEFT INTO LYELL STREET AND TURN RIGHT INTO LYELL STREET TAXI RANK

B. OUTBOUND: FROM LYELL STREET TAXI RANK TURN LEFT INTO QUEEN STREET,TURN RIGHT INTO LYELL STREET ALONG LYEEL STREET INTO CRASHSHAW ROAD ALONG CRAWSHAW ROAD INTO NEWCASTLE ROAD ALONG NEWCASTLE ROAD TURN RIGHT INTO HELPMEKAAR ROAD ALONG HELPMEKAAR ROAD TURN RIGHT INTO P323 ROAD ALONG P325 ROAD TURN RIGHT INTO SHAKA STREET IN EZAKHENI TAXI RANK

ROUTE TWO A. INBOUND : FROM EZAKHENI D SECTION BUS TERMINUS STIMELA ROAD ALONG STIMELA ROAD TURN LEFT INTO P333 TURN LEFT INTO EZAKHENI INDUSTRIAL AREA(PIETERS).

B. OUTBOUND: USE THE SAME ROUTE AS PER FORWARD ROUTE.

12.4 2202DH2202DH00051141 - CONDITIONS/RESTRICTIONS

PASSENGERS MAY BE PICKED UP AND/OR SET DOWN ONLY AT DESIGNATED TAXI BANK OR TAXI STOP, WHICH SHALL EXCLUDE BUS STOPS.

ON THE INBOUND TRIP TO DURBAN, NEWCASTLE, DUNDEE, COLENSO, GREYTOWN NO PASSENGERS MAY BE PICKED UP ENROUTE FROM LEAVING. THE MAGISTERIAL OF KLIPRIVER UNTIL REACHING THE DESTINATION RANK.

ON THE RETURN TRIP TO KKLIPRIVER, NO PASSENGERS MAY BE SET DOWN UNTIL REACHING THE MAGISTERIAL DISTRICT OF KLIPRIVER

ENTRY OR RANKING ON PRIVATE PROPERTY IS NOT PERMITTED WITHOUT PERMISSION OF THE LANDLORD, A COPY OF WHICH MUST BE SUPPLIED TO THE BOARD BEFORE ISSUE OPERATING LICENCE.

WITHOUT HAVING ENTERED INTO AN AGREEMENT WITH OTHER OPERATORS ON A COMMON ROUTE, AS CONTEMPLATED BY SECTION 88 (2) (B) OF ACT 22 OF 2000, THE PICKING UP OR SETTING DOWN OF PASSENGERS ON SUCH ROUTE IS NOT PERMITTED. A COPY OF SUCH AGREEMENT MUST BE SUPPLIED TO THE BOARD.

AT RANKS, WHETHER ON -STREET OR OFF-STREET, ONLY THE TAXIS THAT CAN BE ACCOMMODATED IN THE DEMARCATED AREA MAY OCCUPY THE RANK, EXCESS VEHICLES MUST HOLD ELSEWHERE AT DESIGNATED HOLDING AREAS.

RANK PERMITS OR LETTERS OF AUTHORITY MUST BE PRODUCED IN RESPECT OF ALL RANKS IN MUNICIPAL ARREARS, IN PARTICULAR MAJOR TOWNS AND CITIES.

THE ALLOCATION OF ANY ROUTE OR PORTION OF A ROUTE IS SUBJECT TO THE CONDITION THAT IT HAS BEEN APPROVED AND ALLOCATED IN GOOD FAITH AND THAT SUCH ROUTE WILL BE INVALID SHOULD IT TRANSPIRE THAT THE ROUTE OR PORTION THEREOF WILL, OR HAS CAUSED CONFLICT DUE TO IT HAVING BEEN APPROVED BASED ON INCORRECT OR FALSE INFORMATION SUPPLIED TO THE BOARD OR AS A RESULT OF AN ERROR. IN SUCH INSTANCE THE OPERATING LICENCE MUST BE RETURNED TO THE BOARD FOR CORRECTION.

THE VEHICLE MUST BE COVERED BY MOTOR VEHICLE INSURANCE AS WELL AS PERSONAL LIABILITY INSURANCE



## **GAZETTE**

LGKZNG43-2023-JAN

	Province of KwaZulu-Natal			
1)	Application Number: APP0149447	2)	Gazette Number: LGKZNG43-2023-JAN	
3)	Applicant: MM MBHELE ID NO. 7409096005083 Association: UMZIMKHULU TAXI OWNERS ASSOCIATION	4)	Applicant Address: P O BOX131 UMZIMKULU 3297	
5)	Existing Licence Holder: NOT APPLICABLE ID NO. NOT APPLICABLE	6)	Existing Licence Holder Address: NOT APPLICABLE	
7)	Type of application: NEW OPERATING LICENCE	8)	Operating Licence Number: NOTAVAILABLE	
9)	Vehicle Type: MINIBUS	10)	1 X 15 (SEATED) + 0 (STANDING)	
11)	Region: HARRY GWALA			
12.1	3100LL21007710047955 - FROM UMZIMKULU TO DESTINATION :HARDING FROM UMZIMKULU TAXI RANK TURN RIGHT JOIN R56 PROCEED AND PASS CLYDESDALE PROCEED AND PASS IBISI TOWNSHIP PROCEED AND PASS RIETVLEI SECONDARY SENIOR SECONDARY SCHOOL PROCEED AND TURN RIGHT TO RIETVLEI TAXI RANK AND HOSPITAL THERE ARE DROP-OFF AND PICK-UPS RETURN BACK AND TURN RIGHT JOIN R56 PROCEED ABND TURN LEFT AT MAGALELA JOIN N2 DROP -OFF AND PICK-UPS PROCEED AND TURN RIGHT JOIN MARCHISON STREET AND CROSS MASGRAVE STREET PROCEED AND TURN LEFT JOIN FIELD STREET TO HARDING TAXI RANK AND RETURN ON THE SAME ROUTE.			
12.2	3100LL21009Z10047056 - FROM UMZIMKULU TAXI RANK TURN RIG PROCEED AND PASS RIETVLEI LOCATION PROCEED AND PASS N PROCEED AND JOIN HOPE STREET TURN RIGHT JOIN DOWER ST	NGQUMARHENI JU	CTION PROCEED AND TURN RIGHT JOIN R56, PASS WIMPY	
12.3	3100LL2100D510047050 - UMZIMKULU TO MATATIELE FROM UMZIMKULU TAXI RANK TURN RIGHT JOIN R56 PASS CLYDESDALE PROCEED AND PASS IBISI TOWNSHIP, RIETVLEI LOCATION PROCEED AND TURN RIGHT JOIN R56 PASS WIMPY, PROCEED JOIN HOPE STREET PROCEED AND TURN LEFT JOIN R56 PASS CEDAVILLE PROCEED AND TURN RIGHT JOIN MARKET STREET TO MATATIELE TAXI RANK AND RETURN ON THE SAME ROUTE.			
12.4	3100LL22068T10047952 - UMZIMKULU - PIETERMARITZBURG			
	FROM UMZIMKHULU TAXI RANK TURN LEFT JOIN R56 PASS IXOPO JOIN ALEXANDER PROCEED TURN LEFT JOIN CHIEF ALBERT STR JOIN BOSCHOF TURN LEFT TO SHOPRITE PIETERMARITZBURG TO	REET PROCEED TU		
12.5	3100LL2206LS10047062 - UMZIMKHULU TO DURBAN UMZIMKHULU TAXI RANK TURN LEFT JOIN R56 PROCEED PASS IX N3 PASS CAMPERDOWN PASS MARIAN HILL TOLL PLAZA PROCE ROAD PROCEED JOIN M31 OLD MAIN ROAD (DROP OFF) AND PRO TURN RIGHT TO BEREA ROAD JOIN WEST STREET AND TURN LEF	ED AND TURN LEF OCEED AND TURN	T TO M1 RICHMOND ROAD OFF RAMP TURN LEFT TO RICHMOND RIGHT TO CROMPTON ROAD TURN LEFT TO M13 PROCEED AND	
	PINETOWN ALTERNATIVE ROUTE:FROM UMZIMKULU TAXI RANK TURN RIGHT JOIN R56 PASS IXOPO,PASS RICHMOND TURN RIGHT TO UMLAAS R JOIN N3 TAKE M13 OFF RAMP PROCEED ON M13 TURN LEFT TO M31 OLD MAIN ROAD (DROP OFF PROCEED AND TURN RIGHT TO CROMPTON TU LEFT TO M13 JOIN N3 PROCEED TURN RIGHT TO BEREA ROAD JOIN WEST STREET AND TURN LEFT TO BROOK ROAD AND TURN RIGHT TO DURE THEATRE LANE TAXI RANK.			
	RETURN ROUTE:FROM THEATRE LANE TAXI RANK JOIN WEST ST MARIAN HILL,PASS CAMPER DOWN TURN LEFT TO UMLAAS ROAL UMZIMKHULU TAXI RANK.			
12.6	3100LL3100Ll10047063 - UMZIMKULU - UMTATA			
	FROM UMZIMKULU TAXI RANK TURN RIGHT JOIN R56 PASS CLYD RIETVLEI LOCATION AND HOSPITAL PROCEED AND TURN LEFT J THERE ARE DROP OFFS PROCEED AND PASS TSOLO BRANCH PF JOIN EAGLE STREET TO UMTATA MAIN TAXI RANK AND RETURN (	OIN N2 PASS MT. A ROCEED PASS NOI	YLIFF PASS MT. FRERE. THERE ARE DROP OFFS, PASS QUMBU. RTH CREST CROSS UMTATA BRIDGE PROCEED AND TURN RIGHT.	
12.7	3100LL3100LL00047956 - UMZIMKULU - RIETVLEI			
	PICK-UPS PASS STRAL HOEK BRANCH (DROP-OFF & PICK-UPS) P KWAZULU AND SLOVAS (DROP-OFFS & PICK-UPS) PROCESS TO I MATUGULU BRIDGE, TO MLOZANA (DROP-OFFS &PICK-UPS) PROC & PICK-UPS) PROCEED & CROSS ELUCINGWENI BRIDGE TO KOK	PROCEED TO ELUT DUZE & S.DAMOYI CEED AND CROSS SHILL STOP (DROF PS) PROCESS & PA LEI J.S.S. PROCEEL	THERE ARE (DROP-OFFS & PICK-UPS) PROCEED AND CROSS IBISI LOCATION TO ESIMPINTSHWENI & ESIHLAHLENI (DROP-OFFS P-OFF & PICKUPS) PROCEED TO KWANKOSI STOP (DROP-OFF & ISS GRAVE YARD TO PHOLAPAKI & MAHOBE BRANCH (DROP-OFFS	
12.8	3100LL31000500047954 - FROM UMZIMKHULU TAXI RANK TURN LI HOPEWELL BRANCH AND TURN LEFT JOIN MARGARET STREET P TAXI RANK AND RETURN ONTHE ROUTE. N.B:THERE ARE PICK-UPS AND DROP-OFFS ALONG THE WAY.	EFT JOIN R56 PRO PASS IXOPO HIGH S	CEED AND PASS CARISBROOK STATION PROCEED AND PASS AND SCHOOL PROCEED AND PASS KFC AND TURN RIGHT TO IXOPO	



LGKZNG43-2023-JAN

**REGION: ALL** 

1) Application Number: APP0149450

3) Applicant: TE NTUNZELA ID NO. 7410255515086

Association: MOLWENI WYEBANK TAXI ASSOCIATION

5) Existing Licence Holder: NOT APPLICABLE ID NO. NOT APPLICABLE

7) Type of application: NEW OPERATING LICENCE

9) Vehicle Type: MINIBUS TAXI11) Region: DURBAN WEST

2) Gazette Number: LGKZNG43-2023-JAN

4) Applicant Address: 61 WITCHFIELD GROVE NEWLANDS WEST

6) Existing Licence Holder Address: NOT APPLICABLE

NOT AFFLICABLE

8) Operating Licence Number: LGKZN1503001320

10) 1 X 9-16 (SEATED) + 0 (STANDING)

12.1 2206O52206OY00047572 - MOLWENI TO HILLCREST.

FROM MOLWENI TAXI RANK TURN RIGHT TO INANDA ROAD AND TURN LEFT OLD MAIN ROAD (R103) PROCEED TO A TAXI STOP NEAR BUS TOYOTA AND THEN TURN BACK AT ASHLEY DRIVE TO HILLCREST TAXI RANK AND RETURN TO MOLWENI BY THE SAME ROUTE.

12.2 2206O52206PE00047575 - MOLWENI TO WATERFALL.

FROM MOLWENI TAXI RANK, TURN RIGHT TO INANDA ROAD AND TURN LEFT TO LINK RD AND THEN TURN RIGHT TO ROCK ROAD AND THEN TURN RIGHT INTO INANDA ROAD AND DRIVE INTO WATERFALL TAXI RANK AND THEN BACK TO MOLWENI TAXI RANK ALONG THE SAME ROUTE.

12.3 2206NE2206RK00047577 - HILLCREST TO PINETOWN.

FROM HILLCREST TAXI RANK LEFT INANDA ROAD, LEFT OLD MAIN ROAD, TURN LEFT TO M13 AND TURN LEFT TO OLD MAIN ROAD AND THEN TURN RIGHT TO ANDERSON ROAD AND INTO ANDERSON ROAD TAXI RANK AND RETURN TO HILLCREST TAXI RANK.

12.4 2206O52206OY00047578 - MOLWENI TO KLOOF.

FROM MOLWENI TAXI RANK TURN RIGHT TO INANDA ROAD AND TURN LEFT TO LINK ROAD AND TURN RIGHT INTO BRIDLE ROAD AND PROCEED PAST KRANSKLOOF NATURE RESERVE PROCEED ON KLOOF FALLS ROAD INTO CHURCH ROAD TURN RIGHT INTO OLD MAIN ROAD INTO VILLAGE SHOPPING CENTRE AND RETURN.

12.5 2206O52206LS00047579 - MOLWENI TO DURBAN.

FROM MOLWENI TAXI RANK TURN RIGHT TO INANDA ROAD, LEFT OLD MAIN ROAD THEN TURN LEFT INTO M13 AND LEFT INTO N3 AT PARADISE VALLEY AND PROCEED INTO DURBAN, TURN LEFT INTO BEREA ROAD NORTH, INTO OLD DUTCH ROAD, TURN RIGHT INTO MARKET ROAD, RIGHT INTO UNIVERSITY AVENUE, RIGHT TO LANCERS ROAD, RIGHT INTO WILLS ROAD PROCEED INTO THE ALLOCATED TAXI RANK.

RETURN

FROM WILLS ROAD TAXI RANK, RIGHT INTO WARWICK AVENUE / MARKET ROAD, LEFT INTO WEST STREET, LEFT INTO RUSSEL STREET AND PROCEED DIRECTLY TO THE WESTERN FREEWAY (N3) AND RETURN TO MOLWENI TAXI RANK ALONG THE SAME ROUTE IN THE OPPOSITE DIRECTION.

12.6 2206OZ2206PA00047581 - WYEBANK TO NEW GERMANY - PINETOWN AND RETURN.

FROM WYEBANK TAXI RANK TURN LEFT TO HILLTOP ROAD, AND TURN LEFT INTO CRESCENT THEN TURN RIGHT INTO HILLTOP ROAD, TURN RIGHT INTO WYEBANK ROAD, AND TURN LEFT INTO GLAMIS ROAD, THEN CROSS INTO SANDER ROAD AND TURN LEFT INTO CONVENTRY AVENUE AND LEFT INTO SHEPSTONE ROAD, RIGHT INTO BLASE ROAD AND TURN RIGHT INTO CHELSEA AVENUE AND LEFT INTO ESCOM ROAD, LEFT VALLEY VIEW ROAD, RIGHT INTO LENNER ROAD, LEFT INTO FALCON ROAD, RIGHT INTO OTTO VOLEK ROAD, THEN PROCEED ON STAPLETON ROAD, RIGHT INTO OLD MAIN ROAD, RIGHT INTO ESCOM ROAD, LEFT INTO SUFFERT STREET, RIGHT INTO MASON STREET, RIGHT INTO OPPENHEIMER STREET, LEFT INTO DEVON ROAD RIGHT INTO OPPENHEIMER STREET, RIGHT INTO BEVISS ROAD, LEFT INTO CHERRY ROAD, LEFT INTO HENWOOD ROAD AND TURN AROUND ON HENWOOD ROAD TO REJOIN CHERRY ROAD, LEFT INTO CHERRY ROAD.

12.7 2206OZ2206RK00047582 - WYEBANK TO PINETOWN.

8.1 FROM WYEBANK TAXI RANK TURN LEFT TO CIRCLE DRIVE, PROCEED AND TURN RIGHT TO ORCHID AVENUE AND TURN LEFT INTO DAISY LANE AND TURN RIGHT INTO ALMOND AVENUE AND RIGHT INTO ALOE AVENUE AND LEFT INTO CHERRY ROAD, AND TURN RIGHT INTO CIRCLE DRIVE AND RIGHT INTO WYEBANK ROAD AND TURN RIGHT INTO THUTHUKA DRIVE AND LEFT INTO WYEBANK ROAD, RIGHT INTO UMUNGA ROAD, LEFT UMUNGA ROAD RIGHT MODNI CRESCENT, LEFT UMUNGA ROAD, RIGHT WYBANK ROAD THEN TURN LEFT INTO GLAMIS ROAD AND TURN RIGHT INTO GORDON PIRRIE CRESCENT AND RIGHT INTO GLAMIS ROAD THEN TURN RIGHT INTO BOSSE STREET AND RIGHT INTO BOHMER ROAD CROSS INTO HIGH STREET, TURN RIGHT INTO CAMPBELL ROAD WHICH BECOMES GLENUGIE ROAD AND TURN RIGHT INTO KINGS ROAD AND LEFT INTO ANDERSON ROAD INTO ANDERSON ROAD TAXI RANK AND RETURN BY THE SAME ROUTE TO WYBANK TAXI RANK.

8.2 FROM WYBANK TAXI RANK TURN LEFT INTO UMUNGA ROAD, THEN TURN RIGHT INTO UMDONI CRESCENT AND TURN LEFT INTO UMUNGA ROAD AND LEFT INTO WYBANK ROAD AND RIGHT INTO THUTHUKA DRIVE AND LEFT INTO WYBANK ROAD, THEN LEFT INTO GLAMIS ROAD, TURN RIGHT INTO BOSSE STREET, RIGHT INTO BOHMER ROAD THEN CROSS INTO HIGH SREET AND RIGHT INTO MANORS ROAD AND RIGHT INTO DOONE ROAD, LEFT INTO BEARE DRIVE, CROSS TO JOIN FAIRVIEW CRESCENT AND RIGHT INTO FRINLEIGH ROAD LEFT INTO TYRONE SPY, RIGHT INTO PADFIELD ROAD AND LEFT INTO MANORS ROAD, TURN RIGHT INTO GLENUGIE ROAD AND TURN RIGHT INTO KINGS ROAD AND LEFT INTO ANDERSON ROAD INTO ANDERSON ROAD INTO ANDERSON ROAD TOWN WYBANK TAXI RANK.

8.3 FROM WYBANK TAXI RANK TURN RIGHT INTO DAHLIA DRIVE, RIGHT INTO ZAMOKUHLE ROAD AND TURN RIGHT INTO ROCK AND TURN RIGHT INTO WYBANK ROAD, RIGHT INTO MARIEVALE DRIVE AND TURN RIGHT INTO KRANTZVIEW ROAD AND TURN LEFT INTO EDWIN SWALES ROAD AND PROCEED INTO KLOOFLANDS ROAD AND LEFT INTO BUCKINGHAM ROAD AND LEFT INTO EMOLINE RIGHT INTO DAN PIENAAR ROAD, LEFT INTO DOUGLAS ROAD AND TURN LEFT INTO KLOOF FALLS ROAD AND RIGHT INTO IMPANGELE ROAD, TURN LEFT INTO ABELIA ROAD AND RIGHT INTO CHURCH ROAD, PROCEED TO WILLINGDON AVENUE TURN RIGHT INTO PIONEER ROAD, PROCEED INTO OLD MAIN ROAD, AND TURN LEFT INTO VILLAGE ROAD LEFT INTO MIS AND TURN LEFT INTO OLD MAIN ROAD AND RIGHT INTO ANDERSON ROAD INTO ANDERSON TAXI RANK AND RETURN BY THE SAME ROUTE TO WYBANK TAXI RANK.



## GAZETTE LGKZNG43-2023-JAN

**REGION: ALL** 

12.8	2206OZ2206R400049196 - WYEBANK AND WESTMEAD.

FROM WYEBANK TAXI RANK TURN RIGHT INTO FANNIN ROAD, PROCEED TO UMGABABA ROAD AND TURN BACK BY THE SAME ROAD AND TURN RIGHT INTO WYEBANK ROAD, PROCEED TO PIONEER ROAD, TURN LEFT INTO M13 AND RIGHT INTO RICHMOND ROAD, TURN RIGHT TO TRAFFORD ROAD, HILLCLIMB ROAD INTO GOODWOOD ROAD, PROCEED TO P.M.C. GROUP AND RETURN BY THE SAME ROUTE AND TURN RIGHT INTO HILLCLIMB ROAD, TURN LEFT INTO SUKUZA ROAD, TURN RIGHT INTO KYLAMI ROAD, TURN LEFT INTO CIRCUIT ROAD AND TURN LEFT INTO MALCOLM ROAD, TURN RIGHT INTO ALBERT ROAD, TURN LEFT INTO WESTMEAD ROAD AND TURN LEFT INTO RICHMOND ROAD, CROSS INTO OLD MAIN ROAD AND TURN RIGHT INTO ANDERSON ROAD INTO ANDERSON ROAD TAXI RANK AND RETURN TO WYEBANK ALONG THE SAME ROUTE.

#### 12.9 2206OZ21004R00049197 - WYEBANK TO DURBAN.

FROM MOLWENI TAXI RANK PROCEED BY WYBANK ROAD, TURN LEFT INTO GLAMIS ROAD, CROSS TO SANDER ROAD, TURN LEFT INTO CONVENTRY AVENUE, TURN RIGHT INTO SHEPSTONE ROAD, TURN LEFT INTO OLD MAIN ROAD, TURN RIGHT INTO STAPLETON ROAD, LEFT INTO M13 JOIN N3 TOWARDS DURBAN, LEFT INTO BEREA ROAD NORTH, PROCEED TO JOIN OLD DUTCH ROAD, RIGHT INTO MARKET ROAD, RIGHT INTO UNIVERSITY AVENUE, RIGHT INTO LANCERS LANE, RIGHT INTO WILLS ROAD AND RANK AT WILLS ROAD TAXI RANK.
RETURN ALONG WARWICK AVENUE/MARKET ROAD, LEFT INTO WEST STREET, LEFT INTO RUSSEL STREET AND PROCEED DIRECTLY INTO WESTERN FREEWAY (N3) AND RETURN TO MOLWENI TAXI RANKALONG THE SAME ROUTE IN THE OPPOSITE DIRECTION.

#### 12.10 2206RK2206RK00047568 - MOLWENI TO PINETOWN

FROM MOLWENI TAXI RANK TURN RIGHT TO INANDA ROAD AND PROCEED PASS WATERFALL TO HILLCREST THEN TURN LEFT TO OLD MAIN ROAD AND LEFT TO M13 PROCEED AND TURN LEFT INTO OLD MAIN ROAD AND TURN RIGHT TO ANDERSON RD. INTO ANDERSON RD. TAXI RANK AND RETURN TO MOLWENI.

#### 12.11 2206RK2206RK00047569 - MOLWENI TO NEW GERMANY

FROM MOLWENI TAXI RANK TURN RIGHT TO INANDA ROAD PROCEED TURN LEFT OLD MAIN RD. AND TURN LEFT TO M13 AND TURN LEFT TO OLD MAIN ROAD IN PINETOWN AND TURN LEFT TO GLENUGIE RD. AND THEN TURN RIGHT TO LAUTH ROAD AND TURN LEFT TO CROMPTON STREET AND THEN LEFT TO SHEPSTONE RD. TO NEW GERMANY AND TURN AROUND AND RETURN BY THE SAME ROUTE.

#### 12.12 | 2206RK2206R400047571 - MOLWENI TO WESTMEAD

FROM MOLWENI TAXI RANK TURN RIGHT TO INANDA RD. TURN LEFT OLD MAIN ROAD AND TURN LEFT TO M13 TURN RIGHT TO RICHMOND ROAD LEFT TO TRAFFORD ROAD LEFT TO ALEXANDER ROAD, LEFT ALEXANDER ROAD AND RETURN BY THE SAME ROUTE.



LGKZNG43-2023-JAN

4.	Application Number: ADD0140454		Constitution   CICZNIC 40 0000 IANI
1)	Application Number: APP0149454	2)	Gazette Number: LGKZNG43-2023-JAN
3)	Applicant: ZF DLAMINI ID NO. 7807055305081 Association: IXOPO & DISTRICT TAXI ASSOCIATION	4)	Applicant Address: P.O. BOX 641 IXOPO
5)	Existing Licence Holder: NOT APPLICABLE ID NO. NOT APPLICABLE	6)	3276 Existing Licence Holder Address: NOT APPLICABLE
7)	Type of application: NEW OPERATING LICENCE	8)	Operating Licence Number: NOTAVAILABLE
9)	Vehicle Type: MINIBUS	10)	1 X 15 (SEATED) + 0 (STANDING)
11)	Region: HARRY GWALA		
12.1	22069U22068T10051090 - IXOPO TO PIETERMARITZBURG		
	FROM IXOPO RANK, TURN RIGHT INTO P312 ROAD, TURN TO LEFT P5-2 I RICHMOND, THORNVILLE INTO ALEXANDER ROAD, PIETERMARITZBURG TURN RIGHT INTO LANGALIBALELE (LONGMARKET) STREET, TURN LEFT TAXI RANK AND RETURN TO IXOPO USING THE SAME ROUTE.	TURN LEFT	DURBAN ROAD - CHIEF ALBERT LUTHULI (COMMERCIAL) STREET
12.2	22069U22069U00051091 - IXOPO TO BLAZIUS STORE		
	FROM IXOPO TAXI RANK, TURN RIGHT INTO P 312, TURN LEFT TO P23-1 DROPPING OF PASSENGERS AND RETURN TO IXOPO TAXI RANK USING		
12.3	22069U22069U00051092 - IXOPO TO HIGHFLATS		
	FROM IXOPO TAXI RANK TURN RIGHT INTO P312 ROAD, AFTER 2KM TUR TURN LEFT INTO THE HIGHFLATS TAXI RANK, PICKING-UP AND DROPPIN SAME ROUTE AS THE FORWARD ROUTE.		
12.4	22069U22069U00051094 - IXOPO TO EMASAMINI		
	FROM IXOPO TAXI RANK RIGHT INTO P312 ROAD 1KM TURN LEFT INTO F ROAD P507 INTO P531 TO HELLA ROAD OR D166 SODO STORE OR D232 ALONG THE ROUTE. RETURN TO IXOPO USING THE SAME ROUTE		
12.5	22069U22069U00051095 - IXOPO TO HLANGANANI		
	FROM IXOPO TAXI RANK TURN RIGHT INTO P312 ROAD AFTER 1 KM TUR HLANGANANI,P507,P114,D295. PICKING AND DROPPING OF PASSENGER		
12.6	22069U22069U00051096 - IXOPO TO LUFAFA		
	FROM IXOPO TAXI RANK TURN RIGHT INTO P23-1 ROAD AFTER 15KM TU A3391 AND A3390 INTO LUFAFA. PICKING AND DROPPING PASSENGERS	JRN RIGHT I ALONG THE	NTO D64 ROAD AND ALTERNATIVE ROAD INTO LUFAFA A3394, E ROUTE. RETURN TO IXOPO IS THE SAME ROUTE.
12.7	22069U22069U00051097 - IXOPO TO MADZIKANE		
	FROM IXOPO TAXI RANK TURN RIGHT INTO P312 ROAD AFTER 1KM TURI P122 ROAD AND 6KM INTO P46 ROAD TO P8-3 ROAD TURN LEFT FROM P PASSENGERS), PROCEEDING INTO D141 ROAD TO MADZIKANE LOCATIC IXOPO USING THE SAME ROUTE AS FORWARD ROUTE.	89 ROAD IN	TO CREIGHTON VILLAGE (PICKING AND DROPPING OF
12.8	22069U22069U00051098 - IXOPO TO MAHEHLE		
	FROM IXOPO TAXI RANK, TURN RIGHT INTO P312 ROAD AFTER 1KM TUR ROAD AFTER ABOUT 8KM ON P122 TURN LEFT INTO D380 ROAD 3KM TU PASSENGERS ALONG THE ROUTE. RETURN TO IXOPO USING THE SAME	RN RIGHT II	O P23?1 ROADAMD AFTER ABOUT 30KM TURN LEFT INTO P122 NTO D724 ROAD TO MAHEHLE. PICKING ND DROPPING OF
12.9	22069U22069U00051099 - IXOPO TO EMAZABEKWENI		
	IXOPO TO EMAZABEKWENI TURN RIGHT INTO P312 ROAD FROM P 312 R ROAD ABOUT 8KM TURN RIGHT INTO A2350 ROAD OR LEFT INTO D960 R IXOPO USING THE SAME ROUTE.		
12.10	22069U22069U00051100 - IXOPO TO NOKWEJA		
	FROM IXOPO TAXI RANK TURN LEFT INTO P312 ROAD TURN INTO P408 I 10KM AND TURN LEFT INTO P112 ROAD, PROCEED ABOUT 10KM AND TU PASSENGERS ALONG THE ROUTE. RETURN TO IXOPO USING THE SAME	JRN LEFT IN	
12.11	22069U22069U00051102 - IXOPO TO SANDANEZWE FARM		
	FROM IXOPO TAXI RANK, TURN RIGHT INTO P312 ROAD AND TURN LEFT INTO D818 TO SANDANEZWE FARM. NO PICKING AND DROPPING PASSE	INTO P23-1 NGERS ALC	ROAD ABOUT 40KM TURN RIGHT INTO D308 AND 5KM TURN LEFT ING THE ROUTE. RETURN TO IXOPO USING THE SAME ROUTE.
12.12	22069U2206A010051101 - IXOPO TO RICHMOND FROM IXOPO TAXI RANK TURN RIGHT INTO P312 AFTER 1KM TURN LEFT PROCEED TO SHEPTONE STREET AND NELSON STREET TAXI RANKS. N IXOPO USING THE SAME ROUTE.		
12.13	22069U2206LS10051133 - IXOPO TAXI RANK TO DURBAN.		
	FROM IXOPO RANK, TURN RIGHT INTO P312 ROAD, TURN TO LEFT P5-2 I THORNVILLE INTO DURBAN ROAD, INTO N3, PASS TOLLGATE, INTO OLD LEFT INTO WEST STREET, LEFT INTO BROOK STREET RANK 68B. OFFLO	<b>DUTCH RO</b>	AD, LEFT INTO MARKET STREET, PASS BEREA RAILWAY STATION,
12.14	22069U3202D410051093 - IXOPO TO UMZIMKULU		
	FROM IXOPO TAXI RANK TURN THE LEFT INTO P312 ROAD AFTER 2KM T TUN LEFT INTO UMZIMKULU TAXI RANK. PICKING AND DROPPING OF PA ROUTE		



LGKZNG43-2023-JAN

1)	Application Number: APP0149457	2)	Gazette Number: LGKZNG43-2023-JAN	
3)	Applicant: ZF DLAMINI	4)	Applicant Address:	
'	ID NO. 7807055305081 Association: IXOPO & DISTRICT TAXI ASSOCIATION	,	P.O. BOX 641 IXOPO	
	ASSOCIATION & DISTRICT TAXTASSOCIATION		3276	
5)	Existing Licence Holder: NOT APPLICABLE	6)	Existing Licence Holder Address:	
	ID NO. NOT APPLICABLE		NOT APPLICABLE	
7)	Type of application: NEW OPERATING LICENCE	8)	Operating Licence Number: NOTAVAILABLE	
9)	Vehicle Type: MINIBUS	10)	1 X 15 (SEATED) + 0 (STANDING)	
11)	Region: HARRY GWALA			
12.1	22069U22068T10051090 - IXOPO TO PIETERMARITZBURG			
	FROM IXOPO RANK, TURN RIGHT INTO P312 ROAD, TURN TO LEFT P5-2 RO/ RICHMOND, THORNVILLE INTO ALEXANDER ROAD, PIETERMARITZBURG TU TURN RIGHT INTO LANGALIBALELE (LONGMARKET) STREET, TURN LEFT IN TAXI RANK AND RETURN TO IXOPO USING THE SAME ROUTE.	IRN LEF	DURBAN ROAD - CHIEF ALBERT LUTHULI (COMMERCIAL) STREET,	
12.2	22069U22069U00051091 - IXOPO TO BLAZIUS STORE			
	FROM IXOPO TAXI RANK, TURN RIGHT INTO P 312, TURN LEFT TO P23–1 PA DROPPING OF PASSENGERS AND RETURN TO IXOPO TAXI RANK USING TH			
12.3	22069U22069U00051092 - IXOPO TO HIGHFLATS			
	FROM IXOPO TAXI RANK TURN RIGHT INTO P312 ROAD, AFTER 2KM TURN F TURN LEFT INTO THE HIGHFLATS TAXI RANK. PICKING-UP AND DROPPING ( SAME ROUTE AS THE FORWARD ROUTE.	RIGHT IN OFF OF I	TO P 22-2 ROAD TO HIGHFLATS AND ABOUT 25KM FROM IXOPO PASSENGERS ALONG THE ROUTE. RETURN TO IXOPO USING THE	
12.4	22069U22069U00051094 - IXOPO TO EMASAMINI			
	FROM IXOPO TAXI RANK RIGHT INTO P312 ROAD 1KM TURN LEFT INTO P23-ROAD P507 INTO P531 TO HELLA ROAD OR D166 SODO STORE OR D232 GO ALONG THE ROUTE. RETURN TO IXOPO USING THE SAME ROUTE	-1 ROAD YINTAB <i>I</i>	ABOUT 25KM TURN RIGHT INTO P114 ROAD OR ALTERNATIVE A KRALL EMASAMINI. PICKING AND DROPPING PASSENGERS	
12.5	22069U22069U00051095 - IXOPO TO HLANGANANI			
	FROM IXOPO TAXI RANK TURN RIGHT INTO P312 ROAD AFTER 1 KM TURN L HLANGANANI,P507,P114,D295. PICKING AND DROPPING OF PASSENGERS A	EFT INT	O P23–1 ROAD AND ALTERNATIVE ROAD TO HE ROUTE. RETURN ROUTE TO IXOPO USING THE SAME ROUTE.	
12.6	22069U22069U00051096 - IXOPO TO LUFAFA			
	FROM IXOPO TAXI RANK TURN RIGHT INTO P23-1 ROAD AFTER 15KM TURN A3391 AND A3390 INTO LUFAFA. PICKING AND DROPPING PASSENGERS ALC	I RIGHT ONG THE	NTO D64 ROAD AND ALTERNATIVE ROAD INTO LUFAFA A3394, E ROUTE. RETURN TO IXOPO IS THE SAME ROUTE.	
12.7	22069U22069U00051097 - IXOPO TO MADZIKANE			
	FROM IXOPO TAXI RANK TURN RIGHT INTO P312 ROAD AFTER 1KM TURN LI P122 ROAD AND 6KM INTO P46 ROAD TO P8-3 ROAD TURN LEFT FROM P89 PASSENGERS), PROCEEDING INTO D141 ROAD TO MADZIKANE LOCATION. IXOPO USING THE SAME ROUTE AS FORWARD ROUTE.	ROAD IN	TO CREIGHTON VILLAGE (PICKING AND DROPPING OF	
12.8	22069U22069U00051098 - IXOPO TO MAHEHLE			
	FROM IXOPO TAXI RANK, TURN RIGHT INTO P312 ROAD AFTER 1KM TURN L ROAD AFTER ABOUT 8KM ON P122 TURN LEFT INTO D380 ROAD 3KM TURN PASSENGERS ALONG THE ROUTE. RETURN TO IXOPO USING THE SAME RO	RIGHT II		
12.9	22069U22069U00051099 - IXOPO TO EMAZABEKWENI			
	IXOPO TO EMAZABEKWENI TURN RIGHT INTO P312 ROAD FROM P 312 ROAI ROAD ABOUT 8KM TURN RIGHT INTO A2350 ROAD OR LEFT INTO D960 ROAI IXOPO USING THE SAME ROUTE.	D TURN D.PICKIN	RIGHT INTO P222 ROAD ABOUT 20KM TURN RIGHT INTO P112 IG AND DROPPING PASSENGERS ALONG THE ROUTE. RETUN TO	
12.10	22069U22069U00051100 - IXOPO TO NOKWEJA			
	FROM IXOPO TAXI RANK TURN LEFT INTO P312 ROAD TURN INTO P408 RO/ 10KM AND TURN LEFT INTO P112 ROAD, PROCEED ABOUT 10KM AND TURN PASSENGERS ALONG THE ROUTE. RETURN TO IXOPO USING THE SAME RO	I LEFT IN		
12.11	22069U22069U00051102 - IXOPO TO SANDANEZWE FARM			
	FROM IXOPO TAXI RANK, TURN RIGHT INTO P312 ROAD AND TURN LEFT ININTO D818 TO SANDANEZWE FARM. NO PICKING AND DROPPING PASSENG			
12.12	22069U2206A010051101 - IXOPO TO RICHMOND FROM IXOPO TAXI RANK TURN RIGHT INTO P312 AFTER 1KM TURN LEFT IN PROCEED TO SHEPTONE STREET AND NELSON STREET TAXI RANKS. NO P IXOPO USING THE SAME ROUTE.			
12.13	22069U2206LS10051133 - IXOPO TAXI RANK TO DURBAN.			
	FROM IXOPO RANK, TURN RIGHT INTO P312 ROAD, TURN TO LEFT P5-2 RO/ THORNVILLE INTO DURBAN ROAD, INTO N3, PASS TOLLGATE, INTO OLD DU LEFT INTO WEST STREET, LEFT INTO BROOK STREET RANK 68B. OFFLOAD	TCH RO	AD, LEFT INTO MARKET STREET, PASS BEREA RAILWAY STATION,	
12.14	22069U3202D410051093 - IXOPO TO UMZIMKULU			
	FROM IXOPO TAXI RANK TURN THE LEFT INTO P312 ROAD AFTER 2KM TURI TUN LEFT INTO UMZIMKULU TAXI RANK. PICKING AND DROPPING OF PASSE ROUTE			
	•			



LGKZNG43-2023-JAN

**REGION: ALL** 

Application Number: APP0149479

3) Applicant: NE MBATHA ID NO. 7812265615089

Association: POMEROY TAXI ASSOCIATION

Existing Licence Holder: NOT APPLICABLE 5)

**ID NO.** NOT APPLICABLE

Type of application: NEW OPERATING LICENCE 7)

Vehicle Type: MINIBUS 9) Region: UMZINYATHI 11)

Gazette Number: LGKZNG43-2023-JAN 2)

4) Applicant Address: **POMEROY** 

**Existing Licence Holder Address:** 6)

NOT APPLICABLE

8) **Operating Licence Number: NOTAVAILABLE** 

1 X 15 (SEATED) + 0 (STANDING) 10)

2001BC11008Z10053076 - APPROVED ROUTES POMEROY TAXI ASSOCIATION POMEROY TO JOHANNESBURG:
ALTERNATIVE 1 FROM: POMEROY TAXI RANK (SHEPSTONE STREET) TURN RIGHT INTO R33 POMEROY FOLLOW R33 TO HELPMEKAAR, FOLLOW R33
TO WILSON STREET, DUNDEE, FROM WILSON ST TURN LEFT INTO VICTORIA STREET (R68), FROM VICTORIA STREET TURN RIGHT INTO KARL
LANDMAN STREET (R68), FROM KARL LANDMAN STREET FOLLOW R68, FROM R68 TURN RIGHT INTO R621, FOLLOW R621 TO HATTINGSPRUIT, FROM
HATTINGSPRUIT FOLLOW R621 TO DANNHAUSER, FROM DANNHAUSER FOLLOW R621 TO N11 TURN RIGHT ONTO N11 FOLLOW N11 TO NEWCASTLE,
FROM NEWCASTLE TURN LEFT ONTO R34 (MEMEL), FOLLOW R34 TO MEMEL, FOLLOW R34 TO VREDE, FOLLOW R34 TO COMELIA (R103), FOLLOW
R103 TO VILLERS, FROM VILLERS TURN RIGHT ONTO N3, FOLLOW N3 TO HEIDELBURG, FOLLOW N3 TO JOHANNESBURG, FROM N3 TURN LEFT ONTO
M2, FROM M2 OFF- RAMP ONTO SIEMERT ROAD (M31), FROM SIMERT ROAD (M31) FOLLOW INTO END STREET, FROM END STREET OFF RAMP ONTO
ANDERSON STREET, FROM ANDERSON STREET TO NUGGET STREET, FROM NUGGET STREET TURN LEFT INTO COMMISSIONER STREET, FROM DEVILLERS
STREET TURN LEFT INTO WANDERERS, FROM WANDERERS TURN LEFT INTO NOORD STREET JOHANNESBURG RAILWAY STATION TAXI RANK. 12.1

RETURN, POMEROY TO JOHANNESBURG

RETURN. POMEROY TO JOHANNESBURG.
ALTERNATIVE 2 FROM POMEROY TAXI RANK (SHEPSTONE STREET) TURN RIGHT INTO R33 POMEROY, FOLLOW R33 TO HELPMEKAAR, FOLLOW R33
TO WILSON STREET, DUNDEE, FROM WILSON STREET TURN LEFT INTO VICTORIA STREET (R68), FROM VICTORIA STREET TURN RIGHT INTO KARL
LANDMAN STREET (R68), FROM KARL LANDMAN STREET FOLLOW R68, FROM R68 TURN RIGHT INTO R621 FOLLOW R621 TO HATTINGSPRUIT, FROM
HATTINGSPRUIT FOLLOW R621 TO DANNHAUSER, FROM DANNHAUSER FOLLOW R621 TO N11, TURN RIGHT N11, FOLLOW N117O NEWCASTLE
BYPASS, FROM NEWCASTLE BYPASS FOLLOW N11 TO VOLKSRUS (LAINGSNEK STREET), FROM LAINGSNEK STREET TURN LEFT INTO JOUBERT
STREET, FROM JOUBERT STREET TURN RIGHT INTO DAN PIENAAR STREET (R543), FROM DAN PIENAAR STREET TURN RIGHT ONTO R23 FOLLOW R23
TO STANDERTON (BOTHA STREET), FROM BOTHA STREET TURN LEFT INTO LOMBAARD STREET, FROM LOMBAARD STREET TURN LEFT INTO KROG
STREET, FROM KROG STREET EXIT STANDERTON ON R23 FOLLOW R23 PAS GREYLINGSTAD, FOLLOW R23 RS BALFOUR, FOLLOW R23 TO HEILDELBURG, AT HEILDELBURG TURN RIGHT ONTO N3 JOHANNESBURG, FOLLOW N3 TO JOHANNESBURG, FROM N3 TURN LEFT ONTO M2, FROM M2 OFF RAMP ONTO SIEMERT ROAD (M31), FROM SIEMERT ROAD (M31) FOLLOW INTO END STREET

12.2 2001BC2001BC00053078 - POMEROY TO TUGELA FERRY

FROM POMEROY TAXI (SHEPSTONE STREET) TURN LEFT ONTO R33 FOLLOW R33 TO TUGELA FERRY TAXI RANK OFF- LOAD & LOAD AND RETURN

12.3 2001BC2207BP10053084 - POMEROY TO DUNDEE

> FROM POMEROY TAXI RANK (SHEPSTONE STREET) TURN LEFT ONTO R33 FOLLOW R33 TO HELPMEKAAR, FOLLOW R33 TO WILSON STREET, DUNDEE, FROM WILSON STREET (R68) TURN RIGHT INTO VICTORIA STREET (R68), FROM VICTORIA STREET (R68) TURN LEFT INTO TAXI RANK OFF LOCAL AND LOAD AND RETURN.

KZNNRCBC601NS115122 - FROM POMEROY TAXI RANK (SHEPSTONE STREET) TURN LEFT INTO R33, TURN RIGHT P363(EMZWENI) PASS EMSITHA OFF LOAD AND LOAD, ENTANYEZULU OFF LOAD AND LOAD, STRAIGHT TO MACHIJANE ROAD OFF LOAD AND LOAD, MKHAMU OFF LOAD AND LOAD, TURN RIGHT TO KWALIDIMBI OFF LOAD AND LOAD AND RETURN USING THE SAME ROUTE. 12.4

KZNNRCBC601NS115153 - FROM POMEROY TAXI RANK TURN RIGHT INTO R33, FOLLOW R33 PASS BHOVINI TURN LEFT TO P32 OFF LOAD AND LOAD. 12.5 PASS MOZANE OFF LOAD AND LOAD, KWAMAYITHANQAZE OFF LOAD AND LOAD, FOLLOW HELPMEKAAR ROAD (P32) AND TURN LEFT P361 PASS DOUGLUS OFF LOAD AND LOAD, STRAIGHT TO ELENGE OFF LOAD AND LOAD AND RETURN BACK USING THE SAME ROUTE.

KZNNRCBC601NS115184 - POMEROY TO EMTHALENI FROM POMEROY TAXI RANK TURN LEFT INTO R33, FOLLOW R33 AND TURN LEFT D2287, PASS GORDIN OFF LOAD AND LOAD, GO STRAIGHT WITH D2287 TO STARS OFF LOAD AND LOAD, PASS EMTHALENI OFF LOAD AND LOAD AND RETURN USING THE SAME ROUTE. 12.6

KZNNRCBC601NS115215 - FROM POMEROY TAXI RANK TURN LEFT INTO R33, FOLLOW R33, TURN RIGHT INTO P281, FOLLOW P281 PASS ESTHUBINI PICK AND DROP, FOLLOW P281 PASS KWASHANGASE PICK AND DROP, FOLLOW P281 PASS GUNJANE OFF LOAD AND LOAD, FOLLOW P281 PASS KWAMNYOVU PICK AND DROP, PASS EZWENI, PASS KWANOGEJANE, KWAKHATHELA OFF LOAD AND LOAD UP TO EMANGWENI, ESDIBE PICK AND 12.7 DROP AND RETURN USING THE SAME ROUTE.

KZNNRCBC601NS115246 - POMEROY TO EMZENI 12.8

FROM POMEROY TAXI RANK (SHEPSTONE STREET) TURN LEFT INTO R33, FOLLOW R33 THEN TURN RIGHT INTO P281 PASS ESTHUBINI OFFLOAD AND LOAD, FOLLOW P281 TO KWASHANGASE PICK AND DROP, FOLLOW P281 PASS KWAMNYOVU OFFLOAD AND LOAD, PASS EMZWENI PICK AND DROP AND RETURN USING THE SAME ROUTE.

KZNNRCBC601NS115277 - FROM POMEROY TAXI RANK (SHEPSTONE STREET) TURN LEFT INTO R33 FOLLOW R33 TO ROAD FOUR PICK AND DROP, PASS GWAMANDA PICK AND DROP, PASS MAKHANKANE PICK AND DROP, PASS MQAWENI PICK AND DROP, PASS CHWAKA THEN TURN LEFT INTO D1273 FOLLOW D1273 PASS EMBONGOLWENI PICK AND DROP, PASS ESKHALENI PICK AND DROP PASS ESDAKENI PICK AND DROP, PASS KWATHISINI PICK AND DROP, PASS KWATHISINI UP TO KWANOCOMBOSHE PICK AND DROP AND RETURN BACK USING THE SAME ROUTE. 12.9

KZNNRCBC601NS115308 - FROM POMEROY TAXI RANK (SHEPSTONE STREET) TURN LEFT INTO R33 FOLLOW R33 UP TO ROAD FOUR PICK AND DROF 12.10 GWAMANDA PICK AND DROP, PASS MAKHANKANE PICK AND DROP, PASS MQAWENI PICK AND DROP, PASS CHWAKA THEN TURN LEFT INTO D1273 FOLLOW D1273 PASS EMBONGOLWENI PICK AND DROP, PASS ESKHALENI THAN TURN RIGHT TO KWAGXOBANYAWO PICK AND DROP AND RETURN USING THE SAME ROUTE

KZPRERC2802371 - POMEROY TO EMAHLABA
FROM POMEROY TAXI RANK (SHEPSTONE STREET) TURN LEFT INTO R33 FOLLOW R33 TO ROUD FOUR PICK AND DROP TURN LEFT INTO P365
GWAMANDA PICK AND DROP PASS MAKHANKANE THEN TURN LEFT P365 PASS NTILI PICK AND DROP PASS EHAWINI, EMNGENI, EMAZABELA,
EMAHLABA PICK AND DROP AND RETURN BACK USING THE SAME ROUTE.

KZPRERC2802420 - POMEROY TO OTHAME 12.12

FROM POMEROY TAXI RANK (SHEPSTONE STREE) TURN LEFT INTO R33 FOLLOW R33 TO ROAD FOUR PICK AND DROP, FOLLOW GWAMANDA PICK AND DROP, PASS MAKHANKANE PICK AND DROP, PASS MOAWENI PICK AND DROP, PASS CHWAKA THEN TURN LEFT INTO D1273 FOLLOW D1273 PASS EMBONGOLWENI PASS ESIKHALENI PICK AND DROP FOLLOW D1273 THEN TURN RIGHT KWADUMA PICK AND DROP PASS OSIZWENI PICK AND DROP PASS EMAWELE PICK AND DROP UP TO OTHAME PICK AND DROP AND RETURN BACK USING THE SAME ROUTE.



LGKZNG43-2023-JAN **REGION: ALL** 

12.13

KZPRERC2802469 - POMEROY TO GREYTOWN
FROM GREYTOWN TAXI RANK (SHEPSTONE STREET) TURN LEFT INTO R33 FOLLOW R33 PASS TUGELA FERRY PASS KOPI, PASS KEATES DRIFT,
PASS NGOME AND DROP OFF, FOLLOW R33 THEN TURN RIGHT INTO R74, FOLLOW R74 AND TURN LEFT INTO BELL STREET AND TURN LEFT INTO
SARGEANT STREET UP TO GREYTOWN TAXI RANK DROP OFF AND PICK UP AND RETURN USING THE SAME ROUTE.



LGKZNG43-2023-JAN

**REGION: ALL** 

Gazette Number: LGKZNG43-2023-JAN

. COPPERFIELD CRESCENT

**Existing Licence Holder Address:** 

1 X 9-16 (SEATED) + 0 (STANDING)

Operating Licence Number: LGKZN1403001464

**Applicant Address:** 

NEWLANDS WEST

NOT APPLICABLE

1) Application Number: APP0149491

 Applicant: T MGADI ID NO. 6103100741087

Association: INANDA TAXI OWNERS ASSOCIATION

5) Existing Licence Holder: NOT APPLICABLE

ID NO. NOT APPLICABLE

7) Type of application: NEW OPERATING LICENCE

9) Vehicle Type: MINIBUS TAXI11) Region: GREATER NORTH

Nobiala Tima: MINIDUO TAVI

12.1 2206OA2206LS00049212 - 1.5 EMTSHEBHENI TO DURBAN VIA CONGO INANDA:

CONGO TO DURBAN
FROM THE STARTING POINT AT EMSTHEBHENI TAXI RANK ON M25/MR93, ALONG MR93 AROUND THE CIRCLE, TURNING RIGHT INTO M27, ALONG M27, TURNING RIGHT INTO UN-NAMED ROAD AND PROCEED TO CONGO AND RETURN ALONG THE SAME ROUTE TURNING LEFT INTO M27, ALONG M27, TURN LEFT INTO MR93, ALONG MR93, INTO KWAMASHU HIGHWAY (M25), INTO NORTH COAST ROAD (R12), INTO UMGENI ROAD, (INTO SOLDIER'S WAY AND PROCEED TO SOLDIER'S WAY TAXI RANK), OR (RIGHT INTO LEOPOLD STREET, RIGHT INTO WARWICK AVENUE, INTO CENTENARY ROAD, AND PROCEED TO CENTENARY ROAD TAXI RANK).

2)

4)

6)

8)

10)

UMGENI ROAD, (LEFT INTO ARGYLE ROAD, RIGHT INTO BRICKHILL ROAD, INTO POINT ROAD, RIGHT INTO BAY TERRACE, RIGHT INTO STANGER STREET, LEFT INTO ORDNANCE ROAD, LEFT INTO SOLDIER'S WAY, RIGHT INTO QUEEN STREET, RIGHT INTO FIELD STREET AND PROCEED TO SOLDIER'S WAY, RAY, RIGHT INTO QUEEN STREET, INTO RUSSEL STREET, LEFT INTO LEOPOLD STREET, RIGHT INTO WARWICK AVENUE, INTO CENTENARY ROAD AND PROCEED TO CENTENARY ROAD TAXI RANK. SOLDIER'S WAY, RIGHT INTO PINE STREET, INTO RUSSEL STREET, LEFT INTO LEOPOLD STREET, RIGHT INTO WARWICK AVENUE, INTO CENTENARY ROAD AND PROCEED TO CENTENARY ROAD TAXI RANK. RIGHT INTO LEOPOLD STREET, RIGHT INTO WARWICK AVENUE, RIGHT INTO ALICE STREET, RIGHT INTO SOLDIER'S WAY AND PROCEED TO SOLDIER'S WAY TAXI RANK.

12.2 2206OA21004R00049215 - EMTSHEBHENI TO DURBAN VIA NAMIBIA (INANDA):

NAMIBIA TO DURBAN
FROM THE STARTING POINT AT EMTSHEBHENI TAXI RANK ON M25/MR93, ALONG MR93 AROUND THE CIRCLE, PROCEED STRAIGHT PASSING INANDA
POLICE STATION, ALONG NEWLANDS EXPRESS WAY, TURNING INTO F16 TREE ROAD, ALONG F16 TREE ROAD, TURNING LEFT INTO AN UN-NAMED
ROAD TO NAMIBIA, CONTINUE ALONG AN UN-NAMED ROAD, TURN RIGHT INTO F16 TREE ROAD, RIGHT INTO NEWLANDS EXPRESS WAY, ALONG
NEWLANDS EXPRESS WAY, INTO MR93, ALONG MR93, INTO KWAMASHU HIGHWAY (M25), ALONG M25, TURN RIGHT INTO N2, ALONG N2, LEFT INTO
M21 OFF-RAMP, CONTINUE ALONG THE OFF-RAMP TO THE INTERSECTION WITH M19 (UMGENI ROAD), LEFT INTO M19, INTO UMGENI ROAD (R102),
ALONG UMGENI ROAD AND CONTINUE AS PER (1.4) OR (1.5) ABOVE.

12.3 22060A21004R00049216 - INANDA TO DURBAN
INANDA GLEBE/ NAMIBIA/ MASTEBHINI/ NONHLANHLA'S PLACE FROM EMTSHEBHENI TAXI RANK ON M25/MR93, ALONG THE M25, PASSING THE
TRAFFIC CIRCLE, INTO NEWLANDS EXPRESS WAY (P138), PASSING INANDA POLICE STATION-(INTO EMASTEBHISINI OR TURN LEFT INTO BHEKUZULU
DRIVE, ALONG BHEKUZULU DRIVE, TURN LEFT INTO A ROAD LEADING TO NAMIBIA AND RETURN TURNING TO BHEKUZULU DRIVE OR TURNING LEFT
INTO ITHENDE DRIVE PASSING THE FIRST LEFT, TURNING LEFT JUST BEFORE ETHEMBENI BUTCHERY, ALONG THIS ROAD UNTIL THE T-JUNCTION
WITH BHEKUZULU DRIVE, TURN LEFT INTO BHEKUZULU DRIVE, RIGHT INTO P138 AND PROCEED TO TAXI RANK IN EMTSHEBHENI ON M25/MR93.

12.4 2206OA21004R00049220 - PUTCO DEPORT TO DURBAN VIA MSHAYAZAFE.

FROM EMTSHEBHENI TAXI RANK ON M25/MR93, ALONG M25, TURN RIGHT INTO KWAMSHAYAZAFE (OLD CASSIM STORE), PROCEED ALONG THAT ROAD, TURNING RIGHT BEFORE DEPART, PROCEED ALONG THE NARROW ROAD AND RETURN TURNING RIGHT INTO M25 AND PROCEED AS IN (1.4) OR (1.5) ABOVE.

12.5 2206OA21004B00049221 - PUTCO DEPOT TO DURBAN

PUTCO DEPORT/SPORTS GROUND/SAWOTIFROM: EMTSHEBHENI TAXI RANK ON M25/MR93, ALONG M25, PASSING SHEMBE
MEMEORIAL/KWAMAWULA, TURN LEFT INTO A ROAD OPPOSITE THE ROAD LEADING TO THE OLD PUTCO DEPORT, ALONG THIS ROAD TURNING LEFT
JUST AFTER THE SPORTS GROUND, CONTINEU PASSING KWASAWOTI, AT THE T-JUNCTION TURN RIGHT PROCEEDING UNTIL THE T-JUNCTION
WHICH BECOMES WESTHAM DRIVE, TURN RIGHT PASSING THE SPORTS GROUND, TURN LEFT INTO M25.

12.6 2206OA2206OA00049240 - CHARTER SERVICE

FROM INANDA TO POINTS WITHIN PROVINCE OF KZN ONLY, NO PICKING UP OR SETTING DOWN OF PASSENGERS EN ROUTE.

12.7 2206OA21004R00049210 - NYONI THWELENYE TO DURBAN

FROM EMTSHEBHENI TAXI RANK ON MR25/MR93, AROUND THE CIRCLE, TURNING RIGHT INTO M27, ALONG M27, PASSING HLOLOHOLO AND PROCEED ALONG ALONG ROAD TO NYONI THWELENYE, AND RETURN TO M27, ALONG M27, LEFT INTO MR93, ALONG M293, INTO MR936, INTO ME936, INTO MANDA ROAD ME936, INTO ME936, INT

12.8 2206OA21004R00049213 - EMSTHEBHENI TO DURBAN VIA EMACHOBENI (INANDA) / GWALA'S HOUSE

FROM THE STARTING POINT AT EMSTHABHENI TAXI RANK ON M25/MR93, ALONG MR93,AROUND THE CIRCLE, PROCEED STRAIGHT PASSING INANDA POLICE STATION, ALONG NEWLANDS EXPRESS WAY(D138), ALONG NEWLANDS EXPRESS WAY, TURNING LEFT INTO DALMENY ROAD, CONTINUE PASSING (ETHEMBENI) STORE TO EMEPHENI.

RETURN

ALONG DALMENNY ROAD, TURNING LEFT INTO NEWLANDS EXPRESS WAY, PROCEED ALONG NEWLANDS EXPRESS WAY TO GWALA'S HOUSE AND RETURN ALONG NEWLANDS EXPRESS WAY, INTO MR93, ALONG MR93, INTO KWAMASHU HIGHWAY (M25), ALONG M25, RIGHT INTO N2, ALONG N2, LEFT INTO M25 OFF-RAMP, (LEFT INTO M21 (INANDA ROAD), ALONG M21, INTO SEA COW LAKE ROAD, RIGHT INTO NORTH COAST ROAD, RIGHT INTO NORTH COAST ROAD OR PROCEED ALONG THE OFF-RAMP, TURN LEFT INTO M19 (UMGENI ROAD) INTO UMGENI ROAD (R102), ALONG UMGENI ROAD, AND CONTINUE AS PER (1.4) OR (1.5).

12.9 2206OA21004R00049214 - NGONGWENI TO DURBAN

FROM THE TAXI RANK AT EMSTHEBHENI ON M25/MR93, ALONG MR93 PASSING THE TRAFFIC CIRCLE INTO NEWLANDA EXPRESS WAY (P138), ALONG P138, TURING RIGHT AFTER PASSING EMASTEBHENI, CONTINUE ALONG THE ROADP138, TURNING RIGHT AFTER PASSING EMASTEBHISINI, CONTINUE ALONG THE ROAD TURNING RIGHT INTO OLD MACHOBENI ROAD, ALONG OLD MACHOBENI ROAD, TURN LEFT NEAR THE OLD POST OFFICE BUILDING AND CONTINUE PASSING VISUKUKHANYA PRIMARY SCHOOL. AT THE T-JUNCTION WITH M27 AND PROCEED UNTIL THE T-JUNCTION WITH M27 AND PROCEED TO EMTSHEBHENI TAXI RANK ON M25/MR93.



**GAZETTE** LGKZNG43-2023-JAN

**REGION: ALL** 

12.10 2206OA2206LS00049211 - 1.4 MTSHEBHENI TO DURBAN VIA NGOQOKAZI.

NGOQOKAZI TO DURBAN.
FROM THE STARTING POINT AT EMTSHEBHENI TAXI RANK ON MR25/MR93,ALONG MR93 AROUND THE CIRCLE, TURNING RIGHT INTO M27, ALONG
M27, LEFT INTO MR93/M25, ALONG M25, INTO KWA-MASHU HIGHWAY(M25), TURN RIGHT INTO N2, ALONG THE N2, TURN LEFT INTO THE M21 (INANDA
ROAD)OFF-RAMP, LEFT INTO M21, INTO SEA COW LAKE ROAD, RIGHT INTO NORTH COAST ROAD, INTO SOLDIER'S WAY AND PROCEED TO SOLDIER'S
WAY TAXI RANK, OR RIGHT INTO LEOPOLD STREET, RIGHT INTO WARWICK AVENUE, INTO CENTENARY ROAD AND PROCEED TO CENTENARY ROAD
TAXI RANK.

2)

4)

6)



## **GAZETTE**

LGKZNG43-2023-JAN

**REGION: ALL** 

Gazette Number: LGKZNG43-2023-JAN

**Existing Licence Holder Address:** NOT APPLICABLE

Application Number: APP0149497

3)

Applicant: V MBELE ID NO. 7809155726083
Association: BERGVILLE TAXI ASSOCIATION

5)

Type of application: NEW OPERATING LICENCE 7)

Vehicle Type: MINIBUS 9) Region: UTHUKELA 11)

**Existing Licence Holder:** NOT APPLICABLE **ID NO.** NOT APPLICABLE

**Operating Licence Number: NOTAVAILABLE** 8)

**Applicant Address:** P.O. BOX 3350 BERGVILLE

KWA-ZULU NATAL

3350

1 X 15 (SEATED) + 0 (STANDING) 10)

12.1

2203BS21001900047647 - BETHANY TO BERGVILLE FROM BETHANY TAXI RANK, STRAIGHT WITH P341, TURN TO A1468, TURN BACK TO P341, TURN TO A1335, TURN INTO D443, RETURN TO P341, TURN TO P30, TURN LEFT TO P340, RIGHT TO KINGSWAY, RIGHT TO TATHAM ROAD, LEFT TO WEST STREET, LEFT TO BERGVILLE TAXI RANK AND RETURN ON THE SAME ROUTE.



LGKZNG43-2023-JAN

**REGION: ALL** 

Application Number: APP0149500 1)

3) Applicant: TA NTAKA ID NO. 8303035740083

Association: MANDINI-SUNDUMBILI AND TUGELA TAXI O.A

Existing Licence Holder: TG NGCOBO 5)

**ID NO.** 7908300373088

Type of application: NORMAL TRANSFER 7)

Vehicle Type: MINIBUS 9)

Region: ILEMBE 11)

Gazette Number: LGKZNG43-2023-JAN 2)

4) Applicant Address: SUNDUMBILI

Existing Licence Holder Address: P O BOX 4832 6)

SUNDUMBILI

8) Operating Licence Number: LGKZN0903000288

1 X 16 (SEATED) + 0 (STANDING) 10)

12.1 2206WA2206W900047517 - MANDINI TAXI RANK TO NONGOMA

> FROM MANDINI TAXI RANK USE THE OUTWARDS ROUTES AS STATED IN ROUTE 2 ABOVE THEN ALONG R66 BECOMING KING DINIZULU HIGHWAY IN ULUNDI WHICH CHANGES BACK TO R66 AFTER PASSING ULUNDI, THEN IN NONGOMA STILL ALONG THE SAME ROUTE TURN LEFT INTO NONGOMA TAXI RANK.

FROM NONGOMA TAXI RANK TURN RIGHT INTO R66 THEN PROCEED STRAIGHT TO THE STARTING POINT USING THE SAME FORWARD ROUTE.

12.2 2206WA2202H110047518 - MANDINI TO EMPANGENI

> FROM MANDINI TAXI RANK EITHER DRIVE ALONG ROAD NO.P459 THEN JOIN ROAD NO.258 TOWARDS R102 NORTHWARDS OR DRIVE ALONG ROAD NO.P459 BECOMING WHITE STREET AT ISITHEBE AND PROCEED ALONG AS DETAILED ABOVE IN ROUTE 2 TOWARDS R102,AT EMPANGENI R102 BECOMES GRANTHAM HIGHWAY THEN TURN RIGHT TOWARDS FOURTH AVENUE CIRCLE THEN LEFT AND DRIVE ALONG TANNER ROAD THEN RIGHT INTO A DRIVE-WAY WHICH LEADS TO EMPANGENI TAXI RANK A AND FINALLY LEFT INTO A LONG DISTANCE TAXI RANK.

FROM EMPANGENI TAXI RANK JOIN TANNER ROAD THEN TURN LEFT AND DRIVE INTO FOURTH AVENUE CIRCLE AND PROCEED ALONG R102, USE THE SAME FORWARD ROUTE TO DRIVE BACK TO THE STARTING POINT.

12.3 2206WA1205GJ10047523 - MANDINI TO STANGER

> FROM MANDINI TAXI RANK MAKE USE OF OUTWARD ROUTES AS DETAILED IN ROUTE 1 ABOVE THEN AT AN INTERSECTION OF R102 AND BLYTHEDALE BEACH IN STANGER TURN RIGHT INTO LINK STREET AND RIGHT AGAIN JOINING BALCOMB STREET THEN LEFT INTO STANGER TAXI RANK. RETURN USING THE SAME ROUTE

12.4 2206WA2206LS10047529 - MANDINI TAXI RANK TO DURBAN TAXI RANK

2206WA2206LS1047/529 - MANDINI 1AXI HANK TO DUHBAN 1AXI HANK
FROM MANDINI TAXI RANK PROCEED ALONG AN OUTWARD ROAD FROM THE RANK THEN TURN RIGHT INTO ROAD NO.P459, DRIVE ALONG THEN
TURN LEFT INTO ROAD NO.258 THEN PROCEED ONTO AN ON RAMP TO R102, TURN LEFT SOUTHWARDS ALONG R102.AT STANGER TURN LEFT INTO
BLYTHEDALE BEACH DRIVE ALONG R74 AND THEN JOIN INTO N2 FREEWAY. PROCEED ALONG N2 FREEWAY AND TURN LEFT AT UMHLANGA INTO M41
LEFT INTO M4, THEN PROCEED TOWARDS THE CITY CENTRE ALONG M4 AND TURN RIGHT INTO M17W ARGYLE ROAD THEN LEFT INTO R102 UMGENI
ROAD. PROCEED ALONG AND TURN RIGHT INTO LEOPOLD STREET THEN LEFT MARKET ROAD AND THEN JOIN WILLIAMS ROAD. TURN RIGHT INTO
SMITH STREET THEN RIGHT INTO WARWICK AVENUE. RIGHT INTO ALICE STREET AND THEN LEFT INTO ALBERT STREET AND PARK ON THE RIGHT INTO THE TEACHER'S CENTRE TAXI RANK.

ALTERNATIVE ROUTE

FROM MANDINI TAXI RANK PROCEED AS STATED ABOVE IN ROUTE 1.ALONG ROAD NO.258 TURN RIGHT INTO N2 FREEWAY DRIVE ALONG AND AT E.B. CLOETE JUNCTION TURN LEFT INTO N3 TOWARDS EAST THEN JOIN OLD DUTCH ROAD BECOMING ALICE STREET THEN RIGHT INTO MARKET ROAD PROCEED ALONG AND DROP OFF PASSENGERS AT BEREA STATION THEN PROCEED ALONG WILLIAMS ROAD AND TURN RIGHT INTO SMIT STREET AND PROCEED AS STATED ABOVE TO THE FINAL DESTINATION.

RETURN ROUTE

FROM TEACHER'S CENTRE TAXI RANK EITHER RIGHT INTO UMGENI ROAD TURN RIGHT INTO LEOPOLD STREET AND JOIN CANONGATE ROAD THEN PROCEED STRAIGHT INTO N3 FREEWAY AND DRIVE BACKWARDS USING THE SAME FORWARD ROUTE AS STATED ABOVE OR DRIVE ALONG UMGENI ROAD THEN PROCEED AS STATED IN THE FORWARD ROUTE ABOVE.

12.5

2206WA2100DX10047487 - MANDINI TAXI RANK TO MELMOTH TAXI RANK FROM MANDINI TAXI RANK USE THE OUTWARD ROUTES AS STATED IN ROUTE 2 ABOVE THEN ALONG R66/ R34 MELMOTH BECOMING PIET RETIEF STREET TURN RIGHT INTO VICTORIA STREET AND THEN TURN LEFT INTO MELMOTH TAXI RANK.

FROM MELMOTH TAXI RANK TURN RIGHT INTO VICTORIA STREET AND LEFT INTO PIET RETIEF STREET BECOMING R66 PROCEED ALONG BACKWARDS TO THE STARTING POINT USING THE SAME FORWARD ROUTE.

12.6

2206WA22076I10047489 - MANDINI TAXI RANK TO ULUNDI TAXI RANK FROM MANDINI TAXI RANK USE THE OUTWARD ROUTES AS STATED IN ROUTE 2 ABOVE THEN ALONG R66/ R34 BECOMING R66 WHICH CHANGES INTO KING DINIZULU HIGHWAY IN ULUNDI TURN RIGHT INTO PRINCESS MAGOGO STREET THEN LEFT INTO ULUNDI TAXI RANK

REVERSE ROUTE

FROM ULUNDI TAXI RANK TURN RIGHT INTO PRINCESS MAGOGO STREET THEN LEFT INTO KING DINIZULU HIGHWAY BECOMING R66 THEN DRIVE BACKWARDS ALONG THE SAME FORWARD ROUTE.



LGKZNG43-2023-JAN

**REGION: ALL** 

#### 12.7 2206WA22071T10047514 - MANDINI TO ESHOWE

FROM MANDINI TAXI RANK TURN LEFT INTO ROAD NO.P459 BECOMING WHITE STREET AT ISITHEBE WHICH ALSO CHANGES INTO ROAD NO.P265, PROCEED ALONG AND TURN LEFT AND JOIN R102.TURN LEFT AND PROCEED ALONG R66, TURN LEFT INTO ROAD NO.P323 BECOMING JOHN ROSS HIGHWAY THEN RIGHT INTO OSBORNE ROAD AND INTO A ROAD WHICH LEADS TO ESHOWE TAXI RANK.

#### ALTERNATIVE ROUTE:

FROM MANDINI TAXI RANK TURN RIGHT INTO ROAD NO.459 TURN LEFT INTO ROAD NO. 258 PROCEED STRAIGHT AND TURN LEFT INTO R102 THEN DRIVE ALONG AS STATED ABOVE TO THE FINAL DESTINATION.

ALTERNATIVELY:
DRIVE ALONG ROAD NO.258 AND TURN LEFT INTO N2 FREE WAY THEN LEFT INTO R66 ESHOWE DIRECTION
AND PROCEED ALONG R66 THEN LEFT TURN INTO KANGELA ROAD AND LEFT TURN IN TO MANGOSUTHU
BUTHELEZI DRIVE AND LEFT INTO OSBORNE ROAD THEN RIGHT INTO A ROAD WHICH LEADS TO ESHOWE TAXI RANK.

#### REVERSE ROUTE:

FROM ESHOWE TAXI RANK TURN LEFT INTO MAIN ROAD THEN RIGHT INTO JOHN ROSS HIGHWAY BECOMING ROAD NO.P323 AND THEN DRIVE BACKWARDS USING THE SAME FORWARD ROUTE OR FROM JOHN ROSS HIGHWAY PROCEED INTO OSBORNE ROAD, THEN RIGHT INTO MANGOSUTHU BUTHELEZI DRIVE AND RIGHT INTO KANGELA ROAD THEN RIGHT INTO R66 AND DRIVE BACKWARDS USING THE SAME FORWARD

#### 12.8

2206WA2206W900047516 - MANDINI TAXI RANK TO MTUBATUBA TAXI RANK FROM MANDINI TAXI RANK USE THE OUTWARD ROUTES MENTIONED IN ROUTE 2 ABOVE THEN ALONG ROAD NO. 258 TURN LEFT AND PROCEED ALONG N2 FREE WAY. DRIVE ALONG N2 AND AFTER PASSING KWAMSANE TOWNSHIP TURN RIGHT INTO ROAD NO.P237/ R618 PROCEED ALONG THEN TURN LEFT INTO RIVERVIEW ROAD AND THEN RIGHT INTO INYATHI ROAD RIGHT AGAIN INTO INKOSI MTUBATUBA ROAD THEN PROCEED STRAIGHT TO THE TAXI RANK.

#### RETURN ROUTE

FROM MTUBATUBA TAXI RANK DRIVE ALONG INKOSI MTUBATUBA ROAD THE TURN LEFT INTO INYATHI ROAD AND THEN DRIVE BACKWARDS USING THE SAME FORWARD ROUTE

#### 2206WA22074410047527 - MANDINI TAXI RANK TO MKUZE TAXI RANK 12.9

FROM MANDINI TAXI RANK MAKE USE OF OUTWARDS ROUTES AS DETAILED IN ROUTES 8 & 9 ABOVE, THEN ALONG R102 PROCEED ALONG AS STATED IN ROUTE 14 ABOVE AND ARRIVE AT MKUZE TAXI RANK.



12.8

# **GAZETTE**

LGKZNG43-2023-JAN

**REGION: ALL** 

	1 Tovilice of Rwazulu-Natai		
1)	Application Number: APP0149515	2)	Gazette Number: LGKZNG43-2023-JAN
3)	Applicant: SJ DZANIBE ID NO. 6104045968082 Association: UMZIMKHULU TAXI OWNERS ASSOCIATION	4)	Applicant Address: P O BOX 175 UMZIMKHULU 3297
5)	Existing Licence Holder: NOT APPLICABLE ID NO. NOT APPLICABLE	6)	Existing Licence Holder Address: NOT APPLICABLE
7)	Type of application: NEW OPERATING LICENCE	8)	Operating Licence Number: NOTAVAILABLE
9)	Vehicle Type: MINIBUS	10)	1 X 15 (SEATED) + 0 (STANDING)
11)	Region: HARRY GWALA		
12.1	3100LL21007710047955 - FROM UMZIMKULU TO DESTINATION :HARDIN CLYDESDALE PROCEED AND PASS IBISI TOWNSHIP PROCEED AND P RIGHT TO RIETVLEI TAXI RANK AND HOSPITAL THERE ARE DROP-OFF TURN LEFT AT MAGALELA JOIN N2 DROP -OFF AND PICK-UPS PROCE STREET PROCEED AND TURN LEFT JOIN FIELD STREET TO HARDING	ASS RIETVLE AND PICK-UF ED AND TURN	I SECONDARY SENIOR SECONDARY SCHOOL PROCEED AND TURN PS RETURN BACK AND TURN RIGHT JOIN R56 PROCEED ABND RIGHT JOIN MARCHISON STREET AND CROSS MASGRAVE
12.2	3100LL21009Z10047056 - FROM UMZIMKULU TAXI RANK TURN RIGHT J PROCEED AND PASS RIETVLEI LOCATION PROCEED AND PASS NGQI PROCEED AND JOIN HOPE STREET TURN RIGHT JOIN DOWER STREE	JMARHENI JU	CTION PROCEED AND TURN RIGHT JOIN R56, PASS WIMPY
12.3	3100LL2100D510047050 - UMZIMKULU TO MATATIELE FROM UMZIMKULU TAXI RANK TURN RIGHT JOIN R56 PASS CLYDESDALE PROCEED AND PASS IBISI TOWNSHIP, RIETVLEI LOCATION PROCEED AND TURN RIGHT JOIN R56 PASS WIMPY, PROCEED JOIN HOPE STREET PROCEED AND TURN LEFT JOIN R56 PASS CEDAVILLE PROCEED AND TURN RIGHT JOIN MARKET STREET TO MATATIELE TAXI RANK AND RETURN ON THE SAME ROUTE.		
12.4	3100LL22068T10047952 - UMZIMKULU - PIETERMARITZBURG		
	FROM UMZIMKHULU TAXI RANK TURN LEFT JOIN R56 PASS IXOPO PR JOIN ALEXANDER PROCEED TURN LEFT JOIN CHIEF ALBERT STREET JOIN BOSCHOF TURN LEFT TO SHOPRITE PIETERMARITZBURG TAXI F	PROCEED TU	RN RIGHT JOIN LANGALIBALELE STREET PROCEED TURN LEFT
12.5	3100LL2206LS10047062 - UMZIMKHULU TO DURBAN UMZIMKHULU TAXI RANK TURN LEFT JOIN R56 PROCEED PASS IXOPC N3 PASS CAMPERDOWN PASS MARIAN HILL TOLL PLAZA PROCEED AI ROAD PROCEED JOIN M31 OLD MAIN ROAD (DROP OFF) AND PROCEE TURN RIGHT TO BEREA ROAD JOIN WEST STREET AND TURN LEFT TO	ND TURN LEF D AND TURN	T TO M1 RICHMOND ROAD OFF RAMP TURN LEFT TO RICHMOND RIGHT TO CROMPTON ROAD TURN LEFT TO M13 PROCEED AND
	PINETOWN ALTERNATIVE ROUTE:FROM UMZIMKULU TAXI RANK TURN JOIN N3 TAKE M13 OFF RAMP PROCEED ON M13 TURN LEFT TO M31 C LEFT TO M13 JOIN N3 PROCEED TURN RIGHT TO BEREA ROAD JOIN W THEATRE LANE TAXI RANK.	DLD MAIN ROA	AD (DROP OFF PROCEED AND TURN RIGHT TO CROMPTON TURN
	RETURN ROUTE:FROM THEATRE LANE TAXI RANK JOIN WEST STREE' MARIAN HILL,PASS CAMPER DOWN TURN LEFT TO UMLAAS ROAD TUI UMZIMKHULU TAXI RANK.		
12.6	3100LL3100LI10047063 - UMZIMKULU - UMTATA		
	FROM UMZIMKULU TAXI RANK TURN RIGHT JOIN R56 PASS CLYDESD/ RIETVLEI LOCATION AND HOSPITAL PROCEED AND TURN LEFT JOIN N THERE ARE DROP OFFS PROCEED AND PASS TSOLO BRANCH PROCE JOIN EAGLE STREET TO UMTATA MAIN TAXI RANK AND RETURN ON T	N2 PASS MT. A	YLIFF PASS MT. FRERE. THERE ARE DROP OFFS, PASS QUMBU. RTH CREST CROSS UMTATA BRIDGE PROCEED AND TURN RIGHT.
12.7	3100LL3100LL00047956 - UMZIMKULU - RIETVLEI		
	FROM UMZIMKHULU TAXI RANK TURN RIGHT JOIN R56 PROCEED AND PICK-UPS PASS STRAL HOEK BRANCH (DROP-OFF & PICK-UPS) PROC KWAZULU AND SLOVAS (DROP-OFFS & PICK-UPS) PROCESS TO DUZE MATUGULU BRIDGE, TO MLOZANA (DROP-OFFS & PICK-UPS) PROCEED & PICK-UPS) PROCEED & CROSS ELUCINGWENI BRIDGE TO KOKSHIL PICKUPS) PROCEED TO KWANKOSI STOP (DROP-OFFS & PICK-UPS) PROCESS AND PASS KWANOBILA SCHOOL & RIETVLEI J. ERHAWUKA BRANCH TURN RIGHT TAXI RANK AND RETURN ON THE S	EED TO ELUT & S.DAMOYI ) AND CROSS L STOP (DROI ROCESS & PA S.S. PROCEEI AME ROUTE.	HUMENI THERE ARE (DROP-OFFS & PICK UPS) PROCESS TO THERE ARE (DROP-OFFS & PICK-UPS) PROCEED AND CROSS IBISI LOCATION TO ESIMPINTSHWENI & ESIHLAHLENI (DROP-OFFS P-OFF & PICKUPS) PROCEED TO KWANKOSI STOP (DROP-OFF & LSS GRAVE YARD TO PHOLAPAKI & MAHOBE BRANCH (DROP-OFFS D) AND CROSS DONKERHOEK BRIDGE & PASS BRIDGE PASS
120	3100LL3100O500047054 - EPOM LIMZIMKHI ILLI TAYL BANK TURNU EET	OIN DEC DOO	CEED AND DAKE CARIERDOOK STATION PROCEED AND DAKE AND

3100Ll3100O500047954 - FROM UMZIMKHULU TAXI RANK TURN LEFT JOIN R56 PROCEED AND PASS CARISBROOK STATION PROCEED AND PASS AND HOPEWELL BRANCH AND TURN LEFT JOIN MARGARET STREET PASS IXOPO HIGH SCHOOL PROCEED AND PASS KFC AND TURN RIGHT TO IXOPO TAXI RANK AND RETURN ONTHE ROUTE.

N.B:THERE ARE PICK-UPS AND DROP-OFFS ALONG THE WAY.



LGKZNG43-2023-JAN

**REGION: ALL** 

Application Number: APP0149517

3)

Applicant: CN ZONDO ID NO. 7905220435088 Association: BERGVILLE TAXI ASSOCIATION

**Existing Licence Holder:** NOT APPLICABLE **ID NO.** NOT APPLICABLE 5)

Type of application: NEW OPERATING LICENCE 7)

Vehicle Type: MINIBUS 9)

11) Region: UTHUKELA 12.1

2202F721001900047620 - SANDLWANA - BERGVILLE FROM SANDLWANA TAXI RANK, STRAIGHT WITH P1359, RETURN ON THE SAME ROUTE

Gazette Number: LGKZNG43-2023-JAN 2)

**Applicant Address:** P.O BOX 397 BERGVILLE 4)

Existing Licence Holder Address: NOT APPLICABLE 6)

Operating Licence Number: NOTAVAILABLE 8)

# Closing times for ORDINARY WEEKLY KWAZULU-NATAL PROVINCIAL GAZETTE

The closing time is **15:00** sharp on the following days:

- 28 December, Wednesday for the issue of Thursday 05 January 2023 05 January, Thursday for the issue of Thursday 12 January 2023
- 12 January, Thursday for the issue of Thursday 19 January 2023
- 19 January, Thursday for the issue of Thursday 26 January 2023
- 26 January, Thursday for the issue of Thursday 02 February 2023
- 02 February, Thursday for the issue of Thursday 09 February 2023
- 09 February, Thursday for the issue of Thursday 16 February 2023 16 February, Thursday for the issue of Thursday 23 February 2023
- 23 February, Thursday for the issue of Thursday 02 March 2023
- 02 March, Thursday for the issue of Thursday 09 March 2023
- 09 March, Thursday for the issue of Thursday 16 March 2023
- 15 March, Wednesday for the issue of Thursday 23 March 2023
- 23 March, Thursday for the issue of Thursday 30 March 2023
- 30 March, Thursday for the issue of Thursday 06 April 2023
- 04 April, Tuesday for the issue of Thursday 13 April 2023 13 April, Thursday for the issue of Thursday 20 April 2023
- 20 April, Thursday for the issue of Thursday 27 April 2023
- 25 April, Tuesday for the issue of Thursday 04 May 2023
- 04 May, Thursday for the issue of Thursday 11 May 2023
- 11 May, Thursday for the issue of Thursday 18 May 2023
- 18 May, Thursday for the issue of Thursday 25 May 2023
- 25 May, Thursday for the issue of Thursday 01 June 2023
- 01 June, Thursday for the issue of Thursday 08 June 2023
- 08 June, Thursday for the issue of Thursday 15 June 2023 14 June, Wednesday for the issue of Thursday 22 June 2023
- 22 June, Thursday for the issue of Thursday 29 June 2023 29 June, Thursday for the issue of Thursday 06 July 2023
- 06 July, Thursday for the issue of Thursday 13 July 2023
- 13 July, Thursday, for the issue of Thursday 20 July 2023
- 20 July, Thursday for the issue of Thursday 27 July 2023
- 27 July, Thursday for the issue of Thursday 03 August 2023
- 02 August, Wednesday for the issue of Thursday 10 August 2023
- 10 August, Thursday for the issue of Thursday 17 August 2023
- 17 August, Thursday for the issue of Thursday 24 August 2023
- 24 August, Thursday for the issue of Thursday 31 August 2023
- 31 August, Thursday for the issue of Thursday 07 September 2023
- 07 September, Thursday for the issue of Thursday 14 September 2023
- 14 September, Thursday for the issue of Thursday 21 September 2023 20 September, Wednesday for the issue of Thursday 28 September 2023
- 28 September, Thursday for the issue of Thursday 05 October 2023
- 05 October, Thursday for the issue of Thursday 12 October 2023
- 12 October, Thursday for the issue of Thursday 19 October 2023
- 19 October, Thursday for the issue of Thursday 26 October 2023
- 26 October, Thursday for the issue of Thursday 02 November 2023
- 02 November, Thursday for the issue of Thursday 09 November 2023 09 November, Thursday for the issue of Thursday 16 November 2023
- 16 November, Thursday for the issue of Thursday 23 November 2023
- 23 November, Thursday for the issue of Thursday 30 December 2023
- 30 November, Thursday for the issue of Thursday 07 December 2023
- **07 December,** Thursday for the issue of Thursday **14 December 2023**
- 14 December, Thursday for the issue of Thursday 21 December 2023
- 19 December, Tuesday for the issue of Thursday 28 December 2023

Printed by and obtainable from the Government Printer, Bosman Street, Private Bag X85, Pretoria, 0001. Contact Centre Tel: 012-748 6200. eMail: info.egazette@gpw.gov.za Publications: Tel: (012) 748 6053, 748 6061, 748 6065