

KwaZulu-Natal Province KwaZulu-Natal Provinsie

ISIFUNDAZWE SAKWAZULU-NATALI

Provincial Gazette • Provinsiale Koerant • Igazethi Yesifundazwe


(Registered at the post office as a newspaper) • (As 'n nuusblad by die poskantoor geregistreer) (Irejistiwee njengephephandaba eposihhovisi)

Vol: 17

PIETERMARITZBURG 16 MARCH 2023 16 MAART 2023

No: 2520

Part 1 of 3



a

IMPORTANT NOTICE:

THE GOVERNMENT PRINTING WORKS WILL NOT BE HELD RESPONSIBLE FOR ANY ERRORS THAT MIGHT OCCUR DUE TO THE SUBMISSION OF INCOMPLETE / INCORRECT / ILLEGIBLE COPY.

NO FUTURE QUERIES WILL BE HANDLED IN CONNECTION WITH THE ABOVE.

Contents

Λ	\square	
1	IU.	

Gazette Page No. No. **PROVINCIAL NOTICES • PROVINSIALE KENNISGEWINGS** 444 KwaZulu-Natal Gaming and Betting Regulations, 2012: Determination in terms of Regulation 171 of the Act, that the following games are an other event or contingency upon which bets may be struck in KwaZulu-Natal: Turfsport Pty Ltd 2520 3 445 Road Carrier Permits: KwaZulu-Natal 2520 7

PROVINCIAL NOTICES • PROVINSIALE KENNISGEWINGS

PROVINCIAL NOTICE 444 OF 2023

KWAZULU-NATAL DEPARTMENT OF ECONOMIC DEVELOPMENT, TOURISM & ENVIRONMENT AFFAIRS:

NOTICE

DETERMINATION IN TERMS OF REGULATION 171 OF THE KWAZULU-NATAL GAMING AND BETTING REGULATIONS, 2012, THAT THE FOLLOWING GAMES ARE AN OTHER EVENT OR CONTINGENCY UPON WHICH BETS MAY BE STRUCK IN KWAZULU-NATAL

I, Mr S.A Duma, in my capacity as the Member of the KwaZulu-Natal Executive Council responsible for gaming and betting, and in terms of powers vested in me by regulation 171 of the KwaZulu-Natal Gaming and Betting Regulations, 2012, hereby determine the Turfsport (PTY) LTD –

	TURFSPORT – PRAGMATIC PLAY LIVE GAMES				
1.	Auto-Roulette				
2.	Roulette				
	a. Roulette Azure				
	b. Live Roulette A				
3.	Speed Roulette				
4.	Baccarat & No-Commission Baccarat				
	a. Baccarat A				
	b. Baccarat B				
	c. Baccarat C				
	d. Baccarat D				
	e. Baccarat E				
5.	Speed Baccarat & No-Commission Speed Baccarat				
	a. Speed Baccarat A				
	b. Speed Baccarat B				
	c. Speed Baccarat C				
	d. Speed Baccarat D				
	e. Speed Baccarat E				
6.	Blackjack:				
	a. Blackjack Azure E				
	b. Blackjack Azure I				
	c. Blackjack Azure A				
	d. Blackjack Azure D				
	e. Blackjack Azure H				
	f. Blackjack Azure B				
	g. Blackjack Azure C				

	h. Blackjack Azure J
	,
	i. Blackjack Azure F
	j. Blackjack Azure G
	k. Blackjack A
	I. Blackjack B
	m. Blackjack C
	n. Blackjack D
	o. Blackjack E
	p. Blackjack 17 - Azure
	q. Blackjack 18 - Azure
	r. Blackjack 19 – Azure
	s. Blackjack 20 - Azure
	t. Blackjack 21 - Azure
7.	One Blackjack
8.	Dragon Tiger
9.	Mega Roulette
10	Mega Sic Bo
11.	Mega Wheel
	Virtual Games – Penalty shootout, Greyhound Racing
12.	6/8, Fantastic League, Force 1

to be an other event or contingency upon which bets may be struck in KwaZulu-Natal.

Given under my Hand at Pietermaritzburg, this day of Twenty Thousand and Twenty Three

MR S.A DUMA, MPL

Member of the Executive Council of the Province of KwaZulu-Natal responsible for gaming and betting

UMNYANGO WEZOKUTHUTHUKISWA KOMNOTHO, EZEKUVAKASHA NEZEMVELO WAKWAZULU-NATALI

ISAZISO

ISINQUMO NGOKOMTHETHONQUBO 171 WEMITHETHONQUBO YEMIDLALO YEMALI NOKUBHEJA YAKWAZULU-NATALI, 2012, SOKUTHI LEMIDLALO ELANDELAYO INGEMINYE IMIDLALO ENGABHEJELWA KWAZULU-NATALI

Mina, Mnu. SA Duma, ngokwesikhundla sami njengoNgqongqoshe obhekele ezemidlalo yemali nokubheja, nangokwamandla engiwanikwe umthethonqubo 171 weMithethonqubo yemiDlalo yeMali nokuBheja yaKwaZulu-Natali, 2012, ngalokhu nginquma ukuthi i-Turfsport (PTY) Ltd –

	TURFSPORT – PRAGMATIC PLAY LIVE GAMES			
1.	Αι	uto-Roulette		
2.	Ro	pulette		
	a.	Roulette Azure		
	b.	Live Roulette A		
3.	Sp	beed Roulette		
4.	Ba	accarat & No-Commission Baccarat		
	a.	Baccarat A		
	b.	Baccarat B		
	C.	Baccarat C		
	d.	Baccarat D		
	e.	Baccarat E		
5.	Sp	eed Baccarat & No-Commission Speed Baccarat		
	a.	Speed Baccarat A		
	b.	Speed Baccarat B		
	C.	Speed Baccarat C		
	d.	Speed Baccarat D		
	e.	Speed Baccarat E		
6.	BI	ackjack:		
	a.	Blackjack Azure E		
	b.	Blackjack Azure I		
	C.	Blackjack Azure A		
	d.	Blackjack Azure D		
	e.	Blackjack Azure H		
	f.	Blackjack Azure B		
	g.	Blackjack Azure C		

	h. Blackjack Azure J
	i. Blackjack Azure F
	j. Blackjack Azure G
	k. Blackjack A
	I. Blackjack B
	m. Blackjack C
	n. Blackjack D
	o. Blackjack E
	p. Blackjack 17 - Azure
	q. Blackjack 18 - Azure
	r. Blackjack 19 – Azure
	s. Blackjack 20 - Azure
	t. Blackjack 21 - Azure
7.	One Blackjack
8.	Dragon Tiger
9.	Mega Roulette
10	Mega Sic Bo
11.	Mega Wheel
12.	Virtual Games – Penalty shootout, Greyhound Racing 6/8, Fantastic League, Force 1

ibe ngeminye imidlalo engabhejelwa KwaZulu-Natali.

Sikhishwe ngaphansi kweSandla sami eMgungundlovu, mhla zi-2 kuNhlolanja ngoNyaka weziNkulungwane eziMbili namaShumi amaBili naNtathu.

MNU. SA DUMA, ILUNGU LESISHAYAMTHETHO SESIFUNDAZWE

UNgqongqoshe wesiFundazwe saKwaZulu-Natali obhekele ezemidlalo yemali nokubheja

PROVINCIAL NOTICE 445 OF 2023

	REGION: ALL
2)	Gazette Number: LGKZNG46-2023-FEB
4)	Applicant Address: P O BOX 41519 RICHARDS BAY 3900
6)	Existing Licence Holder Address: NOT APPLICABLE
8)	Operating Licence Number: NOTAVAILABLE
10)	1 X 0-8 (SEATED) + 0 (STANDING)
•	4) 6) 8)

		transport		GAZETTE
		Department:		LGKZNG46-2023-FEB
Ę		Transport Province of KwaZulu-Natal		REGION: ALL
1)	Application Nur	nber: APP0146040	2)	Gazette Number: LGKZNG46-2023-FEB
3)	Applicant: JX M ID NO. 6501305 Association: B-		4)	Applicant Address: P O BOX 1215 MTUBATUBA
5)	Existing Licenc ID NO. NOT APP	e Holder: NOT APPLICABLE PLICABLE	6)	3935 Existing Licence Holder Address: NOT APPLICABLE
7)	Type of applica	tion: NEW OPERATING LICENCE	8)	Operating Licence Number: LGKZN0703000856
9)	Vehicle Type: N	IINIBUS	10)	1 X 15 (SEATED) + 0 (STANDING)
11)	Region: KING C			
12.1				IGENI TURN LEFT INTO TANNER ROAD AND PROCEED TO JOIN IGE, AND RETURN WITH THE SAME ROUTES TO B-RANK.
12.2	2207XJ2207XJ0	0049005 - B-RANK TO LOT 63		
	FROM B-RANK A	AT EMPANGENI TURN RIGHT TO JOIN TANNER I ROBOT,THEN LEFT TO R34 TO A-RANK AND PRO	ROAD AND PROCEED DCEED TO LOT 63 AN	LEFT TO JOIN R34 TO CENTRAL PARK,LOFTHEIM AND TURN D RETURN ALONG THE SAME ROUTE TO B-RANK.
12.3	2207XJ22074410	0049006 - B-RANK TO MTUBATUBA		
	R102, JOIN N2 F		O MTUBA, TURN RIGH	CEED AND TURN LEFT TO JOIN R34 AT THE ROBOT, TURN RIGHT IT TO INKOSI MTUBATUBA ROAD AND PROCEED TO MTUBATUBA
12.4	2207XJ2207WL1	0049013 - B-RANK TO PONGOLA		
	TO R102 PROCE		ROCEED TO GOGELA	CEED AND TURN LEFT TO JOIN R34 AT THE ROBOT, TURN RIGHT , TURN AROUND AND PROCEED ALONG THE N2, RIGHT INTO R29
12.5	2207XJ21007X1	0049014 - B-RANK TO HLABISA		
10.0	RIGHT AND JOI	N N2 NORTH AND TURN LEFT AT NKOBIDE TO		PROCEED AND TURN LEFT TO JOIN R34 AT THE ROBOT TURN A TAXI RANK, AND RETURN WITH THE SAME ROUTE.
12.6		0048996 - B-RANK TO STANGER N EMPANGENI ALONG TANNER ROAD INTO ANI	D PROCEED WITH R1	02 UNTIL REACHING GINGINDLOVU, TURN LEFT INTO R66 AND
	TURN RIGHT TO	R102, TURN RIGHT WITH R74 AND TURN LEFT	TO KING SHAKA ROA	D, TURN LEFT INTO LINK ROAD, TURN RIGHT TO BALCOMB ROAD, COMB ROAD AND TURN RIGHT TO R102 AND RETURN WITH THE
12.7	2207XJ2206WA1	0048997 - B-RANK TO MANDINI		
	TURN RIGHT IN	TO SITHEBE AND PROCEED TO MANDINI. TURN ANK TURN RIGHT TO JOIN WHITE STREET AND	I INTO WHITE STREET	D R102 AND TURN INTO R66 AND TURN RIGHT TO JOIN R102 AGAIN PASS SUNDUMBILI AND PROCEED TO MANDINI TAXI RANK. FROM 58 TO R102, TURN LEFT AT R102 AND RETURN ALONG THE SAME
12.8	2207XJ2206WA1	0049002 - B-RANK TO GINGINDLOVU		
		TAXI RANK IN EMPANGENI TO AND ALONG TAN IT TO GINGINDLOVU TAXI RANK RETURN WITH		CEED TO R102 TURN LEFT AT R66 AND TURN RIGHT TO R102 AGAIN O B-RANK.
12.9	2207XJ22079A1	0049007 - B-RANK TO MBAZWANA		
		TO HLUHLUWE OFF-RAMP AND JOIN R22 TO M		IN R34 AT ROBOT, TURN RIGHT TO R102, JOIN N2 FROM SOUTH RIGHT TO MBAZWANA TAXI RANK RETURN ALONG THE SAME
12.10	2207XJ2100DX1	0049008 - B-RANK TO MKHUZE		
		TAXI RANK IN EMPANGENI TURN RIGHT TO TAN 12 FROM THE SOUTH AND PROCEED TO MKHU		CEED AND TURN LEFT TO JOIN R34 AT THE ROBOT TURN RIGHT ETURN ALONG THE SAME ROUTE TO B-RANK.
12.11	2207XJ22076I10	049015 - B-RANK TO NONGOMA		
	PROCEED AND	JOIN N2 NORTH, AT NKADIBE TURN LEFT AND	JOIN R618 THROUGH	TURN LEFT TO JOIN R34 AT THE ROBOTS TURN RIGHT JOIN R102 HLABISA STRAIGHT TO NONGOMA, PROCEED ALONG R66 TO EFT AT NKWALINE CONTINUE WITH R34 AND PROCEED TO B-RANK
12.12	2207XJ2100I700	049016 - B-RANK TO RICHARDS BAY		
	TURN LEFT TO A	ALUMINA ALLEE PASS ALTON CAFÉ AND COME TURN ALONG BULLION BOULEVARD TO R34 AI	BACK JOINING BULL	R ROAD STRAIGHT TO R34, TURN RIGHT INTO R34 AND PROCEED, ION BOULEVARD STRAIGHT AND TURN LEFT TO GO TOWARDS THE HE SAME ROUTES TO B-RANK
12.13	2207XJ2207W20	0049017 - B-RANK TO MEERENSEE		
				TURN RIGHT TO R34 STRAIGHT TO RICHARDS BAY TAXI RANK ICEED STRAIGHT TO B-RANK AT EMPANGENI ALONG THE SAME
12.14	2207XJ2207XJ0	0049149 - CHARTER SERVICE		
	FROM B-RANK	TAXI ASSOCIATION TAXI RANK TO POINTS WITH	HIN KWAZULU-NATAL	

 transport

 Department:

 Transport

 Province of KwaZulu-Natal

 12.15

 2207XJ2206LS10049151 - B-RANK TO DURBAN

 FROM B-RANK IN EMPANGENI ALONG TANNER ROAD, TURN IN EMPANGENE MUTUA NOT DO IN MARIA ITA OF DURING

GAZETTE LGKZNG46-2023-FEB

REGION: ALL

FROM B-RANK IN EMPANGENI ALONG TANNER ROAD, TURN RIGHT INTO R102, AT MTUNZINI GARAGE TURN LEFT INTO ROAD 297 AND TURN RIGHT INTO AND PROCEED WITH N2 TO JOIN M4 BALLITO OR MOUNT EDGECOMBE ON RAMP AND PROCEED TO DURBAN TURN RIGHT INTO ARGYLE ROAD AND TURN LEFT TO UMGENI ROAD (R102), TURN RIGHT INTO LEOPOLD STREET AND PROCEED TO WARWICK AVENUE AND OFF-LOAD, PROCEED WITH WARWICK AVENUE, RIGHT INTO ALICE STREET, TURN LEFT INTO OSBORNE ROAD OR ANK 35 RETURN FROM OSBORNE ROAD RAND AND TURN RIGHT FIRST AVENUE AND PROCEED WITH RIGHT HAND SIDE INTO STANFORD HILL ROAD, TURN RIGHT TO ARGYLE ROAD AND PROCEED, TURN LEFT AND JOIN M4 THEN LEFT M4 TO JOIN N2 AND RETURN TO B-RANK ALONG THE SAME ROUTES.
 12.16 2207XJ2207XJ00146103 - B-RANK TO MANGUZA
 FROM B-RANK TAXI RANK IN EMPANGENI TURN RIGHT TO JOIN TANNER ROAD AND PROCEED AND TURN LEFT TO JOIN R34 AT THE ROBOT, TURN RIGHT TO JOIN R10 PROCEED STRAIGHT AND JOIN THE N2 FROM THE SOUTH PROCEED ALONG N2 AND TURN RIGHT TO JOIN P522/1 TO BHAMBANANA, TURN RIGHT TO JOIN P522/2 TO PHELANDABA ON THE CHELE TO JOIN R22 FROM MBAZWANA AND PROCEED ALONG R22 TO MANGUZA TAXI RANK WE RETURN WITH R22 VIA MBAZWANA, HLUHLUWE AND JOIN N2 STRAIGHT WITH THE SAME ROUTE.

		transport Department: Transport Province of KwaZulu-Natal		GAZETTE LGKZNG46-2023-FEB REGION: ALL
1)	Application Nur	nber: APP0147420	2)	Gazette Number: LGKZNG46-2023-FEB
3)	Applicant: ZA G ID NO. 57030258 Association: NC	387088	4)	Applicant Address: P O BOX 70873 EMPANGENI 3880
5)	Existing Licenc ID NO. NOT APF	e Holder: NOT APPLICABLE PLICABLE	6)	Existing Licence Holder Address: NOT APPLICABLE
7)	Type of applicat	ion: NEW OPERATING LICENCE	8)	Operating Licence Number: NOTAVAILABLE
9)	Vehicle Type: M	ETERED TAXI	10)	1 X 0-8 (SEATED) + 0 (STANDING)
11)	Region: KING C	ETSHWAYO		
12.1	KZPRERC2901841 - FROM HOUSE NO.10 MANDLANKALA RESERVE TO VARIOUS DESTINATION POINTS WITHUN A FIFTY (50) KILOMETERS RADIUS AND RETURN.			

		transport		GAZETTE	
9		Department: Transport		LGKZNG46-2023-FEB	
4	ALADIAN SUM	Province of KwaZulu-Natal		REGION: ALL	
1)	Application Nur	nber: APP0148077	2)	Gazette Number: LGKZNG46-2023-FEB	
3)	Applicant: S ZO ID NO. 68110455 Association: Plf		4)	Applicant Address: 336338 38TH AVENUE CLERNAVILLE 3610	
5)	Existing Licence ID NO. 65101252	e Holder: MJ KUNENE 273088	6)	Existing Licence Holder Address: P.O BOX 13674 KWANDENGEZI KWAZULU-NATAL KWA-ZULU NATAL 3607	
7)	Type of applicat	tion: NORMAL TRANSFER	8)	Operating Licence Number: LGKZN1503002048	
9) 11)	Vehicle Type: M Region: DURBA		10)	1 X 14 (SEATED) + 0 (STANDING)	
11) 12.1		00049689 - PINETOWN TO ISIPINGO			
	FROM PINETOW TAXI STOP, DRC COAST ROAD, L RANK AT THE IN LEFT INTO N2 A RIGHT INTO ESS STREET DROPP RANK.	IN HILL STREET TAXI RANK SAME AS UMLAZI NMR UP TO PPING PASSENGERS-TAKE RIGHT INTO M30/SOUTH CC EFT INTO R102 DROPPING PASSENGERS, BECOMING JE ITERSECTION OF OLD MAIN ROAD AND PARDY ROAD. R ND TAKE LEFT TO N3 TAKE LEFT INTO M13, TAKE LEFT E COMBE ROAD, DROPPING PASSENGERS AT FRAME TAX ING PASSENGERS –TURN RIGHT INTO OLD MAIN ROAD,	AST ROAD, EFFELS ROA ETURN TRIP EDEN ROAD, I STOP, TUR	XIT 154 LEFT INTO GRIMSBY ROAD, PASS CLAIRWOOD HOSPITAL LEFT INTO PRINCE MCWAYIZENI DRIVE, LEFT INTO OLD SOUTH D, LEFT ALONG JEFFELS ROAD, RIGHT INTO OLD MAIN ROAD AND : RETURN TO M35/OLD MAIN ROAD, TURN RIGHT INTO R102 AND RIGHT M5/ STAPLETON ROAD, LEFT M31/OLD MAIN ROAD, TURN N LEFT TAKE SHEPSTONE ROAD, TURN RIGHT INTO CROMPTON RSON ROAD, LEFT STANFIELD LANE, RIGHT HILL STREET TAXI	
12.2		0049691 - PINETOWN TO DURBAN.			
	5.1. FROM HILL STREET TAXI RANK, INTO HILL STREET, INTO ANDERSON ROAD, LEFT INTO OLD MAIN ROAD (M31) AN PROCEED TO JOIN INTO M13 AND PROCEED TO JOIN N3 TO DURBAN. UPON ENTERING DURBAN PROCEED LEFT TO BRICK FIELD ROAD TO DROP OFF ONLY AND RETURN INTO N3 AND TURN LEFT OFF THE N3 AT TOLLGATE TO DROP OFF ONLY. RETURN ONTO N3 AND PROCEED TO OLD DUTCH ROAD, TURN RIGHT INTO MARKET ROAD AND PROCEED TO RANK 122 TO DROP OFF AND PICK UP PASSENGERS. RETURN TO N3 AND PROCEED ALONG BEREA ROAD SOUTH TO JAN SMUTS HIGHWAY AND PROCEED ALONG M13 INTO OLD MAIN ROAD (M31)AND TURN LEFT INTO ANDERSON STREET OR MOODIE STREET TO THE RANK IN HILL STREET.				
	ALTERNATIVE 1				
	BECOMING JAN	TOWN TAXI RANK, INTO HILL STREET, INTO ANDERSON SMUTS HIGHWAY, LEFT INTO BEREA ROAD NORTH ANE .ONG THE SAME ROUTE IN REVERSE.	ROAD, RIGH PROCEED	T INTO OLD MAIN ROAD (M31) AND PROCEED ALONG (M31 TO M13 TO OLD DUTCH ROAD, RIGHT INTO MARKET ROAD TO RANK 122	
12.3	2206RK22065P0	0049688 - PINETOWN TO HAMMERSDALE			
	1.1. FROM PINETOWN HILL STREET TAXI RANK TURN RIGHT HILL STREET THEN JOINING ANDERSON ROAD - TURN LEFT AT THE ROBOT INTO OLD MAIN RD, RIGHT INTO M13 PROCEED TO KLOOF TAXI STOP-DROPPING –TO GILLITS TAXI STOP DROPPING AND PICKING UP PASSENGERS- TO EMBERTON TAXI STOP DROPPING AND PICKING UP PASSENGERS –TO POLO PONY TAXI STOP DROPPING AND PICKING UP PASSENGERS JOIN N3- TO CLIFEDALE TAXI STOP DROPPING AND PICKING UP PASSENGERS –TO POLO PONY TAXI STOP DROPPING AND PICKING UP PASSENGERS WALLERS GARAGE TAXI STOP DROPPING AND PICKING UP PASSENGERS-HAMMARSDALE (WEBBER) TAXI STOP DROPPING AND PICKING UP PASSENGERS-CROSS THE BRIDGE TOWARDS MPUMALANGA T/SHIP TURN LEFT TO UNIT 6(H) TAXI STOP DROPPING AND PICKING UP PASSENGERS- TO UNIT 3 (C) TAXI STOP DROPPING AND PICKING UP PASSENGERS UNIT 4(D) TAXI STOP DROPPING AND PICKING UP PASSENGERS- TO UNIT 3 (C) TAXI STOP DROPPING AND PICKING UP PASSENGERS UNIT 4(D) TAXI STOP DROPPING AND PICKING UP PASSENGERS- TO MUNTAXI RANK DROPPING AND PICKING UP PASSENGERS NON THE VIEW TO PINETOWN TAXI RANK ALONG THE SAME ROUTE.				
	NB : ROUTE TO PER DAY.	BE OPERATED STRICTLY IN ACCORDANCE WITH AGREE	EMENT WITH	MPUMALANGA TAXI ASSOCIATION – LIMITED TO 37 VEHICLES	
	1.2 PINETOWN T	AXI RANK TO HAMMARSDALE INDUSTRIAL AREA.			
	FROM PINETOWN HILL STREET TAXI RANK, RIGHT HILL STREET THEN JOINING ANDERSON ROAD TURN LEFT INTO OLD MAIN RD PROCEED AND TURN RIGHT INTO M13 PASS KLOOF, DROOPING AND PICKING UP PASSENGERS, TO MAYTIME, DROPPING AND PICKING UP PASSENGERS, TO GILLITS DROPPING AND PICKING UP PASSENGERS, TO EMBERTON DROPPING AND PICKING UP PASSENGERS, TO POLO PONY DROPPING AND PICKING UP PASSENGERS. JOINING N3 CLIFFDALE TAXI STOP DROPPING AND PICKING UP PASSENGERS, AND RETURN TO N3 AND PROCEED TO HAMMARSDALE INTERCHANGE, LEFT INTO P385 DROPPING AND PICKING UP PASSENGERS, TO WALLERS GARAGE, DROPPING AND PICKING UP PASSENGERS, TURN LEFT TOWARDS HAMMARSDALE INDUSTRIAL AREA, DROPPING AND PICKING UP PASSENGERS, TURN RIGHT TO HAMMARSDALE SHOPPING CENTRE DROPPING AND PICKING UP PASSENGERS, TURN RIGHT TO UMLABA VILLAGE, DROPPING AND PICKING UP PASSENGERS, RETURN BACK TO PINETOWN ALONG THE SAME ROUTE DROPPING AND PICKING UP PASSENGERS AND RETURN GANE ROUTE IN REVERSE.				
	NB : ROUTE TO PER DAY.	BE OPERATED STRICTLY IN ACCORDANCE WITH AGREE	EMENT WITH	MPUMALANGA TAXI ASSOCIATION – LIMITED TO 37 VEHICLES	
12.4	2206RK2206L700	0049690 - 4. PINETOWN TO SPRINGFIELD PARK.			
	PROCEED ALON	IG M19 TO THE INTERSECTION WITH N2. TURNS LEFT SI	ERVICE ROA	NTO OLD MAIN ROAD (M31) LEFT INTO ST. JOHNS AVENUE (M19), D, RIGHT INANDA ROAD (M21) AND PROCEED TO SPRINGFIELD N ALONG THE SAME ROUTE TO PINETOWN IN REVERSE.	
	-	G IS PERMITTED IN SPRINGFIELD AND PASSENGERS MA	Y ONLY BE	PICKED UP AND OR SET AT DESIGNATED TAXI STOPS.	
12.5	FROM PINETOW N3, OFF RAMP T			LD MAIN ROAD, RIGHT TO STAPLETON ROAD, LEFT TO M13, INTO WESTVILLE PRISON AND RETURN ON THE SAME ROUTE TO	
12.6		2 - PINETOWN TO WESTMEAD INDUSTRIAL AREA.			
	AND SETTING D DOWN PASSEN	OWN PASSENGERS ON THE INDUSTRIES PROCEED TO	MOTALA FA	EFT TO OLD MAIN ROAD RIGHT TO GILLITS ROAD PROCEEDING RM WHICH IS SITUATED ALONG FACTORIES PICK UP AND SET IRN TO OLD MAIN ROAD RIGHT TO ANDERSON ROAD LEFT TO	

		transport Department: Transport Province of KwaZulu-Natal		GAZETTE LGKZNG46-2023-FEB REGION: ALL
1)	Application Nun	nber: APP0148518	2)	Gazette Number: LGKZNG46-2023-FEB
3)	Applicant: NS C ID NO. 76010956 Association: NC	682082	4)	Applicant Address: 37 CHARLES WINDSOR ROAD HILLARY 4094
5)	Existing Licence ID NO. NOT APF	e Holder: NOT APPLICABLE ² LICABLE	6)	Existing Licence Holder Address: NOT APPLICABLE
7)	Type of applicat	tion: NEW OPERATING LICENCE	8)	Operating Licence Number: NOTAVAILABLE
9)	Vehicle Type: O	THER	10)	1 X 0 (SEATED)
11)	Region: ETHEK	WENI AND ILEMBE		
12.1	HOUSE NO.37 C THE VEHICLE S' TURN LEFT TO. PROCEED STRA STRAIGHT AT T. NO.209 AND PIC HOUSE NO.129. PROCEED STRA PROCEED STRA STRAIGHT TILL	IOIN ENGLISH AVENUE PROCEED TO HOUSE NO.73 IGHT AT HOUSE NO.106 PICK UP 3 LEARNERS PRO JUNCTION TURN RIGHT TO JOIN LEWIS BYRON RO. K UP 3 LEARNERS MAKE A U-TURN PROCEED STRA AND PICK UP 1 LEARNER PROCEED STRAIGHT AT T IGHT AT THE CROSS ROAD TURN RIGHT TO JOIN A IGHT AT T-LIL I REACH BELLAIR PRIMARY SCHOOL AND IGHT AT T-JUNCTION TURN LEFT TO JOIN SEAVIEW IREACH SEAVIEW PRIMARY SCHOOL AND DROP OF	ROAD WITH 2 LEA AND PICK UP 4 L CEED STRAIGHT AD PROCEED TO AIGHT AT T-JUNC HE CROSS ROAD RUNDEL ROAD P D DROP OFF 5 LE. / ROAD PROCEEL FF 10 LEARNERS.	ARNERS TURN LEFT PROCEED STRAIGHT AT THE CROSS ROAD LEARNERS PROCEED PASS MNR PROTECTION SERVICES AT T-JUNCTION TURN RIGHT TO JOIN HUNTLEY ROAD PROCEED HOUSE NO. 184 AND PICK UP 2 LEARNERS PROCEED TO HOUSE TION TURN LEFT TO JOIN HUNTLEY ROAD PROCEED STRAIGHT AT D TURN LEFT TO CHARLES WINDSOR ROAD PASS GLUTA SEAUTY ROCEED AT T-JUNCTION TURN LEFT TO JOIN SARNIA ROAD ARNERS PROCEED STRAIGHT PASS SAINTS ANGLICAN CHURCH D ASS MORNING STAR CRECHE AND DAYCARE PROCEED E THE SAME ROUTE TO DROP THEM OFF AT THEIR HOMES.

		transport Department: Transport Province of KwaZulu-Natal		GAZETTE LGKZNG46-2023-FEB REGION: ALL
1)	Application Nun	nber: APP0148594	2)	Gazette Number: LGKZNG46-2023-FEB
3)	Applicant: N NG ID NO. 92021258 Association: NC	324089	4)	Applicant Address: OSINDISWENI AREA VERULAM 4339
5)	Existing Licence ID NO. NOT APP	• Holder: NOT APPLICABLE LICABLE	6)	Existing Licence Holder Address: NOT APPLICABLE
7)	Type of applicat	ion: NEW OPERATING LICENCE	8)	Operating Licence Number: NOTAVAILABLE
9)	Vehicle Type: O	THER	10)	1 X 0 (SEATED)
11)	Region: ETHEK	VENI AND ILEMBE		
12.1	KZPRERC2898509 - SCHOLARS AND THEIR PERSONAL EFFECTS: NGCOBO RESIDENCE, OSINDISWENI AREA TO VERULAM PRIMARY SCHOOL THE VEHICLE START AT HOME AT NGCOBO RESIDENCE, OSINDISWENT AREA WITH 4 LEARNERS AND TURN RIGHT TO UNNAMED ROAD PROCEED STRAIGHT AND PICK UP 5 LEARNERS AT THEMBU RESIDENCE PROCEED STRAIGHT AND TURN LEFT TO UNNAMED ROAD WITHIN THE AREA AND PIC UP 3 LEARNERS AT NDOSI RESIDENCE PROCEED STRAIGHT AND PASS THE CATHOLIC CHURCH AND PICK UP 3 LEARNERS AT DLAMINI RESIDENCE PROCEED STRAIGHT AND TURN LEFT TO OAKFORD ROAD PROCEED AND PASS OMFORD AGRI-HUB PROCEED STRAIGHT AND TURN LEFT TUCKSHOP PROCEED AND JOIN OAKFIELD PRIORITY STREET PROCEED STRAIGHT AND JOIN TODD STREET AND TURN RIGHT TO RUSSOM STREET PROCEED AND REACH VERULAM PRIMARY SCHOOL AND DROP OFF ALL LEARNERS. I THEN PARK IN THE SCHOOL PARKING AREA WAITING FOR SCHOOL DEPARTURE AND I USE THE SAME ROUTE TO DROP OFF ALL LEARNERS TO THEIR RESPECTIVE HOMES.			

		transport Department: Transport Province of KwaZulu-Natal		GAZETTE LGKZNG46-2023-FEB REGION: ALL
1)	Application Nun	nber: APP0148672	2)	Gazette Number: LGKZNG46-2023-FEB
3)	Applicant: NG M ID NO. 76012454 Association: NC	01086	4)	Applicant Address: B110122 BAPHEHLI AREA AMANZIMTOTI 4126
5)	Existing Licence ID NO. NOT APP	e Holder: NOT APPLICABLE LICABLE	6)	Existing Licence Holder Address: NOT APPLICABLE
7)	Type of applicat	ion: NEW OPERATING LICENCE	8)	Operating Licence Number: NOTAVAILABLE
9)	Vehicle Type: O	THER	10)	1 X 0 (SEATED)
11)	Region: ETHEK	VENI AND ILEMBE		
12.1	KZPRERC2897774 - SCHOLARS AND THEIR PERSONAL EFFECTS: HOUSE NO.B110122 BAPHEHLI AREA TO COLLINGWOOD PRIMARY SCHOOL THE VEHICLE STARTS AT HOME HOUSE NO.B110122 BAPHEHLI AREA, WITH 3 LEARNERS THEN TURN LEFT TO UNNAMED ROAD WITHIN THE AREA PROCEED STRAIGHT AND PICK UP 2 LEARNERS AT HOUSE NO.B110138 PROCEED STRAIGHT AND PICK UP 4 LEARNERS AT HOUSE NO.B110159 PROCEED STRAIGHT THEN LEFT TO REEVES ROAD PROCEED AND PICK UP 5 LEARNERS AT HOUSE NO.1836 PROCEED WITH D1058 AND JOIN SCHOOL ROAD PROCEED TO SEADOONE ROAD PROCEED STRAIGHT AND TIVN LEFT TO OUTER RING ROAD PROCEED AND PASS AMADIZINTOTI PROCEED STRAIGHT AND PASS THE OLD AIRPORT PROCEED STRAIGHT TURN RIGHT TO GRIMSBY ROAD THEN LEFT TO LEICESTER ROAD PROCEED AND REACH NINGIZIMU SPECIAL SCHOOL AND DROP OFF 5 LEARNERS, U-TURN TO SOUTH COAST ROAD AND JOIN BARRIER LANE THEN LEFT TO QUALITY STREET CONTINUE AND TURN RIGHT TO LANSDOWNE ROAD PROCEED AND TURN LEFT TO LERWICK ROAD PROCEED DATAKE THE SECOND EXIT ON THE RIGHT TO AUSTERVILLE DRIVE PROCEED AND TURN RIGHT TO GOEDE HOOP STREET AND REACH COLLINGWOOD PRIMARY SCHOOL AND DROP OFF 9 LEARNERS.			

	transport Department: Transport Province of KwaZulu-Natal		GAZETTE LGKZNG46-2023-FEB REGION: ALL
1)	Application Number: APP0149108	2)	Gazette Number: LGKZNG46-2023-FEB
3)	Applicant: MP DLAMINI ID NO. 6503295457086 Association: NOT AVAILABLE	4)	Applicant Address: P O BOX 36191 JOZINI 3969
5)	Existing Licence Holder: NOT APPLICABLE ID NO. NOT APPLICABLE	6)	Existing Licence Holder Address: NOT APPLICABLE
7)	Type of application: NEW OPERATING LICENCE	8)	Operating Licence Number: NOTAVAILABLE
9)	Vehicle Type: OTHER	10)	1 X 0 (SEATED)
11)	Region: UMKHANYAKUDE		
12.1	KZPRERC2901400 - SCHOLARS AND THEIR PERSONAL EFFECTS: DLAMINI RESIDENCE, OPHONDWENI AREA TO OPHONDWENI PRIMARY S THE VEHICLE START AT HOME AT DLAMINI RESIDENCE, OPHONDWENI A LEARNERS AT NXUMALO RESIDENCE, PROCEED AND TURN RIGHT TO U RESIDENCE, PROCEED STRAIGHT THEN TURN RIGHT TO UNNAMED ROA PROCEED TO PICK UP 4 LEARNERS AT GUMEDE RESIDENCE, PROCEED NDLOVU RESIDENCE, PROCEED THEN TURN LEFT TO UNNAMED ROAD PASS COTTON FARM, PROCEED THEN TURN LEFT TO JOIN 41198 ROAD, SLIGHTLY RIGHT AND PROCEED, THEN REACH OPHONDWENI PRIMARY	AREA, TURN NNAMED R AD THEN PI STRAIGHT THEN PROC PROCEED	OAD THEN PROCCED, PICK UP 2 LEARNERS AT SHONGWE CK UP 3 LEARNERS AT KHUMALO RESIDENCE, TURN LEFT THEN THEN TURN RIGHT AND PROCEED TO PICK UP 3 LEARNERS AT SEED AND TURN LEFT TO JOIN D&50 ROAD, PROCEED STRAIGHT STRAIGHT, TURN RIGHT ON 41196 ROAD THEN PROCEED, CURVE

		transport Department: Transport Province of KwaZulu-Natal		GAZETTE LGKZNG46-2023-FEB REGION: ALL
1)	Application Nun	nber: APP0149109	2)	Gazette Number: LGKZNG46-2023-FEB
3)	Applicant: MR M ID NO. 91022461 Association: NC	46083	4)	Applicant Address: P O BOX112 JOZINI 3969
5)	Existing Licence ID NO. NOT APP	e Holder: NOT APPLICABLE LICABLE	6)	Existing Licence Holder Address: NOT APPLICABLE
7)	Type of applicat	ion: NEW OPERATING LICENCE	8)	Operating Licence Number: NOTAVAILABLE
9)	Vehicle Type: O	THER	10)	1 X 0 (SEATED)
11)	Region: UMKHA	NYAKUDE		
12.1	MYENI RESIDEN THE VEHICLE ST LEARNERS AT S PICK UP 3 LEAR RESIDENCES, PI ROAD, THE PRO JOZINI DAM WAI ROAD AND PRO TURN BACK TO 236, PROCEED T SCHOOL, PROCI THEN GO BACK	ITHOLE RESIDENCE, PROCEED AND PICK UP 2 LE, NERS AT MTHOMBENI RESIDENCE, PROCEED THE ROCEED THEN TURN LEFT TO PICK UP 3 LEARNEF (CEED STRAIGHT PASS KWADLULANGBONE ROYA L, PROCEED STRAIGHT THEN TURN LEFT TO P 44 CEED THEN TURN RIGHT PROCEED TURN LEFT AN D9 ROAD, JOIN D9 ROAD ON THE LEFT THEN PRO THEN TURN RIGHT TO UNNAMED ROAD THEN PRO EED AND REACH SINI THEZEKILE PRIMARY SCHOO	INI AREA, TURN R ARNERS AT MANZ N TURN RIGHT TC S AT MBULI RESII L PALACE, PROCE 9, PROCEED STR. ND REACH NETHE. CEED THEN JOIN F CEED THEN JOIN F CEED TOWARDS (JL AND DROP OFF	LIGHT TO JOIN UNNAMED ROAD THEN PROCEED TO PICK UP 3 INI RESIDENCE, PROCEED THEN TURN LEFT THEN PROCEED TO D UNNAMED ROAD TO PICK UP 4 LEARNERS AT MBATHA DENCE, PROCEED THEN TURN RIGHT TO JOIN UNNAMED MAIN EED AND TURN LEFT TO JOIN P 522-1, PROCEED STRAIGHT PASS AIGHT PASS JOZINI MALL, PROCEED THEN TURN LEFT TO D9 ZEKILE PRIMARY SCHOOL AND DROP OFF 6 LEARNERS THEN P 449 ON THE RIGHT, THEN PROCEED AND TURN LEFT TO JOIN P QONDILE AREA, PROCEED STRAIGHT PASS EMANQAYINI PRIMARY THE REST OF THE LEANERS. ISE THE SAME ROUTE IN THE AFTERNOON WHEN PICKING THEM

	Dep Trai	ansport partment: hsport vince of KwaZulu-Natal		GAZETTE LGKZNG46-2023-FEB REGION: ALL
1)	Application Number:	APP0149111	2)	Gazette Number: LGKZNG46-2023-FEB
3)	Applicant: MR MYENI ID NO. 9102246146083 Association: NOT AV		4)	Applicant Address: P O BOX112 JOZINI 3969
5)	Existing Licence Hold ID NO. NOT APPLICA		6)	Existing Licence Holder Address: NOT APPLICABLE
7)	Type of application: N	EW OPERATING LICENCE	8)	Operating Licence Number: NOTAVAILABLE
9)	Vehicle Type: OTHER		10)	1 X 0 (SEATED)
11)	Region: UMKHANYAK	UDE		
12.1	MYENI RESIDENCES, (THE VEHICLE STARTS LEARNERS AT SITHOL PICK UP 3 LEARNERS THEN TURN LEFT TO F STRAIGHT PASS KWAI PROCEED STRAIGHT T THEN TURN RIGHT PR JOIN D9 ROAD ON THE RIGHT TO UNNAMED F REACH SINI THEZEKIL THEN GO BACK TO PA	E RESIDENCE, PROCEED AND PICK UP 2 LEARN AT MTHOMBENI RESIDENCE, TURN RIGHT TO UI ICK UP 3 LEARNERS AT MBULI RESIDENCE, PRO DULLANGBONE ROYAL PALACE, PROCEED AND HEN TURN LEFT TOP 449, PROCEED STRAIGHT OCEED TURN LEFT AND REACH NETHEZEKILE F LEFT THEN PROCEED THEN JOIN P 44G ON TH ICAD THEN PROCEED TOWARDS QONDILE ARE E PRIMARY SCHOOL AND DROP OFF THE REST	NI AREA TURN IERS AT MANZ NNAMED ROAL OCEED THEN TURN LEFT TO PASS JOZINI PRIMARY SCHU E RIGHT, THEI A PROCEED S OF THE LEARI	RIGHT TO JOIN UNNAMED ROAD THEN PROCEED TO PICK UP 3 INI RESIDENCE, PROCEED THEN TURN LEFT THEN PROCEED TO D TO PICK UP 4 LEARNERS AT MBATHA RESIDENCES, PROCEED TURN RIGHT TO JOIN UNNAMED MAIN ROAD, THE PROCEED JOIN P SZ2-L, PROCEED STRAIGHT PASS JOZINI DAM WALL, MALL, PROCEED THEN TURN LEFT TO D9 ROAD AND PROCEED DOL AND DROP OFF 6 LEARNERS THEN TURN BACK TO D9 ROAD, N PROCEED AND TURN LEFT TO JOIN P 236, PROCEED THEN TURN TRAIGHT PASS EMANQAYINI PRIMARY SCHOOL, PROCEED AND VERS. SE THE SAME ROUTE IN THE AFTERNOON WHEN PICKING THEM

		transport Department: Transport Province of KwaZulu-Natal		GAZETTE LGKZNG46-2023-FEB REGION: ALL
1)	Application Nun	nber: APP0149119	2)	Gazette Number: LGKZNG46-2023-FEB
3)	Applicant: TC M ID NO. 78062605 Association: NC	554087	4)	Applicant Address: P O BOX 53 JOZINI 3969
5)	Existing Licence ID NO. NOT APF	e Holder: NOT APPLICABLE LICABLE	6)	Existing Licence Holder Address: NOT APPLICABLE
7)	Type of applicat	ion: NEW OPERATING LICENCE	8)	Operating Licence Number: NOTAVAILABLE
9)	Vehicle Type: O	THER	10)	1 X 0 (SEATED)
11)	Region: UMKHA	NYAKUDE		
12.1	MYENI RESIDEN THE VEHICLE S' MKHWANAZI RE UP 2 LEARNERS THEN PROCEEE TURN RIGHT TH LEFT TO JOIN D THEN TURN BAG 236, PROCEED T THEZEKILE PRIN THEN GO BACK	SIDENCE, PROCEED THEN TURN LEFT, PROCEED ANI AT P 522-L, PROCEED STRAIGHT PASS JOZINI DAM W, , TURN RIGHT THEN PROCEED AND REACH JOZINI PF EN PROCEED TO RE-JOIN P 522-1, PROCEED AND TUF 9 ROAD THEN PROCEED, TURN RIGHT TO UNNAMED R X TO D9 ROAD, JOIN D9 ON THE LEFT THEN PROCEE THEN TURN RIGHT TO UNNAMED ROAD THEN PROCEE IHEN TURN RIGHT TO UNNAMED ROAD THEN PROCEE IHEN TURN RIGHT TO UNDAMED ROAD THEN PROCEE INTY ARY SCHOOL AND DROP OFF THE REST OF THE LEA	EA TURN LEFT D PICK UP 1 LE VALL 3 LEARNE RIMARY SCHOO RN LEFT TO JO ROAD THEN RE D THEN JOIN F ED STRAIGHT F RNERS.	TO UNNAMED ROAD THEN PROCEED TO PICK UP 1 LEARNER AT EARNER AT DLAMINI RESIDENCE PROCEED STRAIGHT AND PICK CRS, PROCEED STRAIGHT THEN TURN RIGHT TO UNNAMED ROAD DL AND DROP OF 2 LEARNERS THEN MAKE U-TURN, PROCEED TO DIN P449 THEN PROCEED PASS JOZINI MALI, PROCEED THEN TURN EACH NETHEZEKA PRIMARY SCHOOL AND DROP OFF 1 LEARNER, Y449 ON THE RIGHT, THEN PROCEED AND TURN LEFT TO JOIN P PASS MAPHAYA PRIMARY SCHOOL, PROCEED AND REACH SINI ISE THE SAME ROUTE IN THE AFTERNOON WHEN PICKING THEM

		transport Department: Transport Province of KwaZulu-Natal		GAZETTE LGKZNG46-2023-FEB REGION: ALL
1)	Application Nun	nber: APP0149121	2)	Gazette Number: LGKZNG46-2023-FEB
3)	Applicant: BZ D ID NO. 73011857 Association: NC	76080	4)	Applicant Address: P O BOX 210 JOZINI KWAZULU-NATAL 3969
5)	Existing Licence ID NO. NOT APP	e Holder: NOT APPLICABLE LICABLE	6)	Existing Licence Holder Address: NOT APPLICABLE
7)	Type of applicat	ion: NEW OPERATING LICENCE	8)	Operating Licence Number: NOTAVAILABLE
9)	Vehicle Type: O	THER	10)	1 X 0 (SEATED)
11)	Region: UMKHA	NYAKUDE		
12.1	DLAMINI RESIDE THE VEHICLE S' RESIDENCE, PR NGCOBO RESID THEN TURN RIG KGN AUTO SPAF PROCEED THEN P522-L THEN PR STRAIGHT UNTI THEN GO BACK	OCEED THEN TURN RIGHT THEN PICK UP 2 LEARN ENCE PROCEED THEN TURN LEFT TO UNNAMED R HT TO PICK UP 3 LEARNERS AT KHOZA RESIDENCI RES PROCEED THEN TURN LEFT TO UNNAMED RO/ REACH MGABADELI PRIMARY SCHOOL AND DROP IOCEED CROSS INKIWANE RIVER PROCEED TO JOI L REACH SINETHEZEKILE HIGH SCHOOL AND DROP	I AREA, TURN RIC ERS AT HADEBE OAD THEN PICK I E, PROCEED STR AD THEN PROCEP OFF 7 LEARNER N P449 AHEAD, P OFF THE REST (GHT TO UNNAMED ROAD TO PICK UP 3 LEARNERS AT MAKHATHINI RESIDENCE, PROCEED STRAIGHT THEN PICK UP 3 LEARNERS AT UP 4 LEARNERS AT MSOMI RESIDENCE, PROCEED STRAIGHT AIGHT THEN TURN LEFT TO D850 ROAD THEN PROCEED PASS ED, STRAIGHT THEN TURN RIGHT TO UNNAMED MAIN ROAD, S THEN MAKE A U-TURN THEN PROCEED THE TURN RIGHT TO ROCEED THEN TURN RIGHT TO UNNAMED ROAD, PROCEED OF THE LEARNERS. ISE THE SAME ROUTE IN THE AFTERNOON WHEN PICKING THEM

	transport Department: Transport Province of KwaZulu-Natal		GAZETTE LGKZNG46-2023-FEB REGION: ALL
1)	Application Number: APP0149126	2)	Gazette Number: LGKZNG46-2023-FEB
3)	Applicant: BZ DLAMINI ID NO. 7301185776080 Association: NOT AVAILABLE	4)	Applicant Address: P O BOX 210 JOZINI KWAZULU-NATAL 3969
5)	Existing Licence Holder: NOT APPLICABLE ID NO. NOT APPLICABLE	6)	Existing Licence Holder Address: NOT APPLICABLE
7)	Type of application: NEW OPERATING LICENCE	8)	Operating Licence Number: NOTAVAILABLE
9)	Vehicle Type: OTHER	10)	1 X 0 (SEATED)
11)	Region: UMKHANYAKUDE		
12.1	KZPRERC2901645 - SCHOLARS AND THEIR PERSONAL EFFECTS: DLAMINI RESIDENCE, OTHOBOTHINI AREA TO NETHEZEKA PRIMARY THE VEHICLE STARTS AT HOME DLAMINI RESIDENCE, OTHOBOTHINI RESIDENCE, PROCEED THEN TURN RIGHT THEN PICK 3 LEARNERS / MSIYANE, NDLAZI RESIDENCE, PROCEED STRAIGHT LEFT TO UNNAM JOIN P52-1 ROAD THEN PROCEED STRAIGHT THEN PICK 2 LEARNEI CROSS IKIWANE RIVER PROCEED TO JOIN P449 AHEAD, PROCEED T HIGH SCHOOL, THEN PROCEED WITH D9 ROAD AND TURN RIGHT TO SCHOOL. IN THE AFTERNOON THE VEHICLE WILL USE THE SAME ROUTE TRAN	I AREA TURNS AT MNGOMEZU MED ROAD THE RS AT MKHWAN THEN TURN LEF AN UNNAMED	LU RESIDENCE, PROCEED STRAIGHT THEN PICK 5 LEARNERS AT IN PICK 2 LEARNERS THEN TURN BACK TO THE SAME ROUTE TO VAZI RESIDENCE PROCEED STRAIGHT THEN TURN LEFT TO IT TO D9 ROAD AND DROP OFF LEARNERS AT SINETHEZEKILE ROAD AND DROP OFF LEARNERS AT NETHEZEKA PRIMARY

		transport Department: Transport Province of KwaZulu-Natal		GAZETTE LGKZNG46-2023-FEB REGION: ALL
1)	Application Num	ber: APP0149129	2)	Gazette Number: LGKZNG46-2023-FEB
3)	Applicant: TA MF ID NO. 701010562 Association: NO	29085	4)	Applicant Address: P O BOX 36091 JOZINI
				3969
5)	Existing Licence ID NO. NOT APPL	Holder: NOT APPLICABLE ICABLE	6)	Existing Licence Holder Address: NOT APPLICABLE
7)	Type of application	on: NEW OPERATING LICENCE	8)	Operating Licence Number: NOTAVAILABLE
9)	Vehicle Type: OT	HER	10)	1 X 0 (SEATED)
11)	Region: UMKHAN	IYAKUDE		
12.1	MPONTSHANE RE THE VEHICLE ST RESIDENCE, OPH TURN LEFT GRAV L PROCEED STR/	IONDWENI AREA PROCEED STRAIGHT PICK UP 5 LEA /EL ROAD PROCEED STRAIGHT PICK UP 5 LEARNERS AIGHT TURN RIGHT A1196 ROAD PROCEED AND DRO	NDWENI AREA RNERS AT DL S AT NDLOVU P OFF ALL LEA	A TURN RIGHT AND JOIN D1836 PICK UP 4 LEARNERS AT GUMEDE AMINI RESIDENCE, OPHONDWENI AREA PROCEED STRAIGHT AND RESIDENCE, OTHOBOTHINI AREA PROCEED RIGHT AND JOIN P522-1

	Departm Transpo			GAZETTE LGKZNG46-2023-FEB REGION: ALL
1)	Application Number: APP0	149134	2)	Gazette Number: LGKZNG46-2023-FEB
3)	Applicant: TE MTHEMBU ID NO. 7806295458080 Association: NOT AVAILAE	LE	4)	Applicant Address: P O BOX 1005 JOZINI 3969
5)	Existing Licence Holder: N ID NO. NOT APPLICABLE	OT APPLICABLE	6)	Existing Licence Holder Address: NOT APPLICABLE
7)	Type of application: NEW (PERATING LICENCE	8)	Operating Licence Number: NOTAVAILABLE
9)	Vehicle Type: OTHER		10)	1 X 0 (SEATED)
11)	Region: UMKHANYAKUDE			
12.1	MTHEMBU RESIDENCE, MAC FROM MY PLACE OF MTHEM VARIOUS STOP ALONG P522 AND TURN LEFT TO THE UN ROAD AND TURN RIGHT JOI SAPS ON THE LEFT HAND S PICK UP LEARNERS IN ONE MUNICIPALITY OFFICES ON	PROCEED STRAIGHT AND PASS JOZI NAMED ROAD DEZIBUKWENI HIGH S NGP449 ROAD AND PROCEED STRAIC DE AND TURN LEFT TO THE UNNAME POINT AND MAKE A U-TURN THEN TUP POINT AND MAKE A U-TURN THEN TUP	INI TOWN THEN TU GCHOOL AND DROI GHT AND JOIN P52 D ROAD AFTER JO RN RIGHT TO THE IMARY SCHOOL TO	I LEFT AND JOIN ROAD NUMBER P522/1 PICK UP LEARNERS IN JRN RIGHT JOIN ROAD NUMBER P449 AND PROCEED STRAIGHT P OFF LEARNERS THEN MAKE A U-TURN ON THE SAME UNNAMED 27 PASS JOZINI TOWN THEN PROCEED STRAIGHT PASS JOZINI ZINI CAR WASH AND PROCEED TOWARDS JOZINI MOSQUE AND UNNAMED ROAD AND PROCEED STRAIGHT AND PASS JOZINI D DROP OFF LEARNERS. IG LEARNERS BACK TO THEIR PLACE OF RESIDENCE.

	transport Department: Transport Province of KwaZulu-Natal		GAZETTE LGKZNG46-2023-FEB REGION: ALL
1)	Application Number: APP0149136	2)	Gazette Number: LGKZNG46-2023-FEB
3)	Applicant: TE MTHEMBU ID NO. 7806295458080 Association: NOT AVAILABLE	4)	Applicant Address: P O BOX 1005 JOZINI 3969
5)	Existing Licence Holder: NOT APPLICABLE ID NO. NOT APPLICABLE	6)	Existing Licence Holder Address: NOT APPLICABLE
7)	Type of application: NEW OPERATING LICENCE	8)	Operating Licence Number: NOTAVAILABLE
9)	Vehicle Type: OTHER	10)	1 X 0 (SEATED)
11)	Region: UMKHANYAKUDE		
12.1	KZPRERC2901498 - SCHOLARS AND THEIR PERSONAL EFFECTS: MTHEMBU RESIDENCE, MACHIBINI TO NETHEZEKA PRIMARY SCHOOL FROM MY PLACE OF MTHEMBU RESIDENCE AT MACHIBINI THE VEHICLE STOP ALONG P52/L, PROCEED STRAIGHT AND PASS JOZINI TOWN THE UNNAMED ROAD TO JOY HOUSE PRIMARY SCHOOL TO DROP OFF LEAF TURN LEFT JOIN P449 ROAD AND PROCEED STRAIGHT PASS JOZINI TOWN THE SINETHEZEKLLE HIGH SCHOOL, THEN PROCEED WITH D9 AND TURN RIP PRIMARY SCHOOL. THEN IN THE AFTERNOON THE VEHICLE WILL USE THE SAME ROUTE T	EN TURN RIC RNERS THEM LL THEN TU GHT TO THE	SHT JOIN P449 AND PROCEED STRAIGHT THEN TURN LEFT TO NMAKE A U-TURN BACK ON THE SAME UNNUMBERED ROAD AND RN LEFT TO D9 ROAD AND DROP OFF LEARNERS AT UNNAMED ROAD AND DROP OFF LEANERS AT NETHEZEKA

		transport Department: Transport Province of KwaZulu-Natal		GAZETTE LGKZNG46-2023-FEB REGION: ALL
1)	Application Nun	1ber: APP0149137	2)	Gazette Number: LGKZNG46-2023-FEB
3)	Applicant: TC M ID NO. 78062605 Association: NC	54087	4)	Applicant Address: P O BOX 53 JOZINI 3969
5)	Existing Licence ID NO. NOT APP	B Holder: NOT APPLICABLE LICABLE	6)	Existing Licence Holder Address: NOT APPLICABLE
7)	Type of applicat	ion: NEW OPERATING LICENCE	8)	Operating Licence Number: NOTAVAILABLE
9)	Vehicle Type: O		10)	1 X 0 (SEATED)
11)	Region: UMKHA	NYAKUDE		
12.1	MYENI RESIDEN THE VEHICLE ST NDABA RESIDEN LEARNERS AT K PROCEED STRA WALL, PROCEED STRA WALL, PROCEET SCHOOL AND DI LEFT TO JOIN PA ROAD THEN REA PROCEED THEN PROCEED STRA THE LEARNERS. THEN GO BACK	ICE, PROCEED THEN TURN LEFT, PROCEED AND PIC HOMO RESIDENCE, THEN TURN LEFT TO UNNAMED F IURN RIGHT TO PICK UP 3 LEARNERS AT ZWANE RES IGHT PASS KWADLULANGBONE ROYAL PALACE, PRC D STRAIGHT THEN TURN RIGHT TO UNNAMED ROAD OFF 5 LEARNERS THEN MAKE A U-TURN, PROCE 149 THEN PROCEED PASS JOZINI MALL, PROCEED TH ACH NETHEZEKA PRIMARY SCHOOL AN DROP OFF 4 I JOIN P 449 ON THE RIGHT, THEN PROCEED AND TUP IGHT PASS MAPHAYA PRIMARY SCHOOL, PROCEED /	EA, TURN LEFT K UP 2 LEARNE ROAD, THEN PF SIDENCE, PROC DCEED AND TUI THEN PROCEEL EED TO TURN R EEN TURN LEFT LEARNERS, THI RN LEFT TO JOI AND REACH SIN	TO UNNAMED ROAD THEN PROCEED TO PICK UP 3 LEARNERS AT RS AT CELE RESIDENCE PROCEED STRAIGHT AND PICK UP 3 ROCEED TO PICK UP 4 LEARNERS AT MKHIZE RESIDENCE, SEED STRAIGHT THEN LEFT TO JOIN UNNAMED MAIN ROAD, RN LEFT TO JOIN P 522-1, PROCEED STRAIGHT PASS JOZINI DAM 0, TURN RIGHT THEN PROCEED AND REACH JOZINI PRIMARY IGHT THEN PROCEED TO RE-JOIN P 522-1, PROCEED AND TURN TO JOIN D9 ROAD THEN PROCEED, TURN RIGHT TO UNNAMED EN TURN BACK TO D9 ROAD, JOIN D9 ROAD ON THE LEFT THEN N P 238, PROCEED THEN TURN RIGHT TO UNNAMED ROAD THEN NI THEZEKILE PRIMARY SCHOOL AND DROP OFF THE REST OF SE THE SAME ROUTE IN THE AFTERNOON WHEN PICKING THEM

		transport Department: Transport Province of KwaZulu-Natal		GAZETTE LGKZNG46-2023-FEB REGION: ALL
1)	Application Nur	nber: APP0149244	2)	Gazette Number: LGKZNG46-2023-FEB
3)	Applicant: MT T ID NO. 80061859 Association: NC	518080	4)	Applicant Address: PO BOX 301 INGWAVUMA 3968
5)	Existing Licence ID NO. NOT APF	e Holder: NOT APPLICABLE PLICABLE	6)	Existing Licence Holder Address: NOT APPLICABLE
7)	Type of applicat	tion: NEW OPERATING LICENCE	8)	Operating Licence Number: NOTAVAILABLE
9)	Vehicle Type: O	THER	10)	1 X 0 (SEATED)
11)	Region: UMKHA	NYAKUDE		
12.1	TEMBE RESIDER THE VEHICLE S OSHABENI TUCI LEARNERS AT N TO DAMASEKO . RIVER AND JOIN STRAIGHT AND AND TURN RIGH 2 LEARNERS AT P443 PROCEED LEARNER AT NI UP 2 LEARNERS DROP OFF ALL 1	SHOP AND PICK UP 2 LEARNERS AT THABETHE RE- KOSI RESIDENCE PROCEED STRAIGHT TO NYATHIN AREA AND PICK UP 1 LEARNER AT MSWELI RESIDEN I P443 AND THE LEFT TO UNNAMED ROAD AND PICK PASS EZISIZE DISABILITY CENTER THEN LEFT TO DI IT TO UNNAMED ROAD AND REACH MPONTSHINI PR MNGOMEZULU RESIDENCE PROCEED STRAIGHT AI AND PICK UP 2 LEARNERS AT NDLANZI RESIDENCE DLANZI RESIDENCE PROCEED AND PICK UP 4 LEAR A TMIGOMEZULU RESIDENCE PROCEED STRAIGH A TMIGOMEZULU RESIDENCE PROCEED STRAIGH EARNERS. EARNERS. XT TO THE SCHOOL AND WAIT FOR SCHOOL DEPAF	I AREA AND TURI SIDENCE, U-TUR II AREA AND PICI ICE PROCEED AI UP 3 LEARNERS BS1 AND PICK UP IMARY SCHOOL ND PICK UP 3 LE. NEXT TO NGWA' NERS AT MBAMA T AND TURN LEI	N RIGHT ON D1842 PROCEED STRAIGHT AND TURN LEFT TO IN TO D1842 AND TURN RIGHT PROCEED AND PICK UP 3 K UP 4 LEARNERS AT GUMEDE RESIDENCE PROCEED STRAIGHT ND JOIN D1840 AT THE T-JUNCTION AND CROSS NGWAVUMA S AT MNGOMEZULU RESIDENCE, U-TURN TO P443 PROCEED 2 LEARNERS AT MNGOMEZULU RESIDENCE PROCEED STRAIGHT AND DROP OFF ALL LEARNERS, THEN LEFT TO N851 AND PICK UP 2 ARNERS AT NXUMALO RESIDENCE PROCEED AND THEN LEFT TO VUMA HIGH SCHOOL PROCEED TO MAGUGU AREA AND PICK UP 2 LI RESIDENCE PROCEED ON NKONDOSINI AREA AND PICK UP 2 LI RESIDENCE PROCEED AND JOIN NKONDOSINI AREA AND PICK UP 2 ETHE SAME ROUTE TO DROP OFF ALL LEARNERS TO THEIR

		transport Department: Transport Province of KwaZulu-Natal		GAZETTE LGKZNG46-2023-FEB REGION: ALL
1)	Application Nur	nber: APP0149259	2)	Gazette Number: LGKZNG46-2023-FEB
3)	Applicant: AT M ID NO. 66112104 Association: NC	72088	4)	Applicant Address: 32 LANGENHOVEN ROAD NAPIERVILLE PIETERMARITZBURG 3201
5)	Existing Licence ID NO. NOT APP	9 Holder: NOT APPLICABLE 2LICABLE	6)	Existing Licence Holder Address: NOT APPLICABLE
7)	Type of applicat	ion: NEW OPERATING LICENCE	8)	Operating Licence Number: NOTAVAILABLE
9)	Vehicle Type: O	THER	10)	1 X 0 (SEATED)
11)	Region: ETHEK	WENI AND ILEMBE		
12.1	HOUSE NO.2701 FROM HOUSE N NO.3705 LAYBY STRAIGHT AND DRIVE STRAIGH DUBE ROAD TO STOP AT NO.104 PICK UP 1 LEAR NO.8772 SIPHES PICK UP 1 LEAR STRAIGHT TO N REACH T-JUNCT	ROAD TO PICK UP 1 LEARNER. DRIVE STRAIGHT AB TURN LEFT TO DUBE ROAD, FROM THE CORNER DF A BOUT 700M AND STOP AT NO.337 DUBE ROAD TI PICK UP 1 LEARNER, DRIVE STRAIGHT ABOUT 200M IS TO PICK UP 1 LEARNER, DRIVE STRAIGHT UNTIL NER, DRIVE STRAIGHT AND STOP AT NO.7771 SIPHI SIHLE ROAD TO PICK UP 1 LEARNER, DRIVE STRAIG NER, TAKE A U-TURN AND DRIVE BACK TO LAYBY R O.13685 SOKHELA ROAD TO PICK UP 2 LEARNERS,	T-JUNCTION ANE GOUT 800M AND S RIVE ABOUT 400N O PICK UP 2 LEAI M AND STOP AT N T-JUNCTION ANE ESIHLE ROAD TO HT TO T-JUNCTIC GOAD, DRIVE STR TAKE A U-TURN,	D TURN LEFT AT LAYBY ROAD, DRIVE UP THE ROAD AND STOP AT STOP AT 3907 LAYBY ROAD TO PICK UP 1 LEARNER, DRIVE M AND STOP AT NO.726 DUBE ROAD TO PICK UP 1 LEARNER, RNER'S, DRIVE STRAIGHT ABOUT 900M AND STOP AT NO.1031 00.1040 DUBE ROAD TO PICK UP 2 LEARNERS, DRIVE 100M AND D TAKE A LEFT TURN TO SIPHESIHLE ROAD, AT NO.1376 STOP AND D TAKE A LEFT TURN TO SIPHESIHLE ROAD, AT NO.1376 STOP AND D PICK UP 1 LEARNER, DRIVE STRAIGHT ABOUT 1KM AND STOP AT DN AND TAKE LEFT AND STOP AT NO.1736 CORNER LOUNGE TO XAIGHT UNTIL YOU REACH SOKHELA ROAD AND TURN LEFT, DRIVE DRIVE BACK TO LAYBY ROAD. DRIVE STRAIGHT UNTIL YOU INTO INCHANGA PRIMARY SCHOOL ENTRANCE. USE SAME

		transport Department: Transport Province of KwaZulu-Natal		GAZETTE LGKZNG46-2023-FEB REGION: ALL
1)	Application Nun	nber: APP0149537	2)	Gazette Number: LGKZNG46-2023-FEB
3)	Applicant: LN C ID NO. 7806061	ELE	_, 4)	Applicant Address: P.O BOX 176 IZINGOLWENI
5)	Existing Licence ID NO. NOT APP	9 Holder: NOT APPLICABLE PLICABLE	6)	4260 Existing Licence Holder Address: NOT APPLICABLE
7)	Type of applicat	ion: NEW OPERATING LICENCE	8)	Operating Licence Number: NOTAVAILABLE
9)	Vehicle Type: M		10)	1 X 15 (SEATED) + 0 (STANDING)
11)	Region: UGU-O		,	
12.1	21008S21004R10	0050684 - IZINGOLWENI TO DURBAN		
		ED TAXI RANK IN IZINGOLWENI, TURN LEFT INTO N2-22, ANI), LOAD AND RETURN ALONG THE FORWARD ROUTE IN RE		.EFT INTO M4. PROCEED ALONG M4 TO DURBAN APPROVED TAXI
12.2	21008S21008S00	0050687 - IZINGOLWENI TO EDEN STORE		
	FROM IZINGOLWENI TAXI RANK TAKE P284 TO EDEN STORE APPROVED TAXI RANK. OFFLOAD, LOAD AND RETURN ALONG THE FORWARD ROUTE IN REVERSE.			COFFLOAD, LOAD AND RETURN ALONG THE FORWARD ROUTE IN
12.3	21008S21008S00	0050709 - IZINGOLWENI RURAL TO HARDING		
	FROM IZINGOLV FORWARD ROU		-22 INTO	HARDING TAXI RANK.OFFLOAD, LOAD AND RETURN ALONG THE
12.4	21008S21008S00	0050719 - IZINGOLWENI TO MARGATE		
	ROUTE.			T TO MARGATE TAXI RANK AND RETURN ALONG THE SAME
12.5)050732 - FROM IZINGOLWENI TAXI RANK TAKE P284, TURN 5 THE FORWARD ROUTE IN REVERSE.	LEFT TO) P57 ROAD AND INTO BIZANA TAXI RANK. OFFLOAD, LOAD AND
12.6	21008S21008S00	0050736 - IZINGOLWENI TO ORIBI FLATS		
	FROM IZINGOLV	VENI TAXI RANK TURN TO N2-22 ORIBI FLATS AND RETURN	ALONG	THE SAME ROUTE.
12.7	21008S21008S00	050769 - IZINGOLWENI TO THONJENI / MAHLABATHINI.		
	FROM IZINGOLV	VENI TAXI RANK, TURN LEFT TO N2-22, TURN RIGHT TO D86	50 TO TH	ONJENI / MAHLABATHINI AND RETURN ALONG THE SAME ROUTE.
12.8	21008S21008S00	0050773 - IZINGOLWENI TO THUNGWA TAXI RANK.		
	FROM IZINGOLV FORWARD ROU		84 TO TH	IUNGWA TAXI RANK. OFFLOAD, LOAD AND RETURN ALONG THE
12.9	21008S2100HE1	0050765 - IZINGOLWENI TO PORT SHEPSTONE TAXI RANK.		
	FROM IZINGOLV		RAIGHT	THROUGH TO PORT SHEPSTONE TAXI RANK AND RETURN ALONG
12.10	22064C2206LS10	0050681 - IZINGOLWENI TO CHIBINI		
		ED TAXI RANK IN IZINGOLWENI TURN RIGHT INTO P284,INT(THE FORWARD ROUTE IN REVERSE.	O N2,TUF	RN LEFT INTO P58, TO CHIBINI TAXI RANK. OFF LOAD, LOAD AND
12.11	2209WC2209WC	00050609 - IZINGOLWENI TO GCILIMA BAMBULA		
		ED TAXI RANK IN IZINGOLWENI, INTO P284. PROCEED ALON GCILIMA TAXI RANK, OFFLOAD, LOAD AND RETURN ALONG		NTO APPROVED TAXI RANK BAMBULA TAXI RANK, TURN LEFT TO RWARD ROUTE IN REVERSE.
12.12	KZPRERC2709712 - FROM OSIZWENI TAXI RANK OB1 STREET LEFT INTO P483,TURN LEFT JOINING N11 ROAD,TURN RIGHT ALLEN STREET,TURN TO NEWCASTLE MALL TAXI RANK AND RETURN.			

		transport Department: Transport Province of KwaZulu-Natal		GAZETTE LGKZNG46-2023-FEB REGION: ALL
1)	Application Nun	1ber: APP0149754	2)	Gazette Number: LGKZNG46-2023-FEB
3)	Applicant: BQ L ID NO. 85060604 Association: NC	99082	4)	Applicant Address: P.O BOX10053 MARBURG 4240
5)	Existing Licence ID NO. NOT APF	e Holder: NOT APPLICABLE LICABLE	6)	Existing Licence Holder Address: NOT APPLICABLE
7)	Type of applicat	ion: NEW OPERATING LICENCE	8)	Operating Licence Number: NOTAVAILABLE
9)	Vehicle Type: M	INIBUS	10)	1 X 15 (SEATED) + 0 (STANDING)
11)	Region: UGU-O	GWINI		
12.1	LUSHABA RESIE THE TRANSPOR APPLICANTS'S F CHILDREN OKUJ LUSHABA, ASAN SHOP ON THE R MEMELA, CHULI EZITENDENI EZI CRECHE, PASS D1116 I TAKE RI PRIMARY TO DR I TURN LEFT AN LUSHABA. I PRC MARBURG PRIM SIYAMBULELO N OSCAR BORCHE ROAD TO DROP ON THE RIGHT H GOING BACK US MITCHELL ROAD IN THE AFTERNO IN THE MORNIN'	ESIDENCE D1116 GG MURCHISON WARD 20 TO POI ILE LUSHABA, SIPHELELE LUSHABA, ESINAKO MADI ELEJAMA, ANDISWA DLOMO AND LUKHANYO GGWA IGHT AND PICK SIYAM BULELO MKHUNGO AT THE T JMANCI MDITSHWA, NGCEBO, NGCWETI KHAN AND NSTHA AND I PICK UP OLWETHU GUMEDE AND YON THE GENISIS AND MURCHISON PRIMARY SCHOOL I GHT TO JOIN THE N2 MAIN ROAD TO PORT SHEPSTI OP LUKHANYO GGWARU. I PROCEED WITH MERLW D JOIN WATTERSON STREET TO DEEP VALE ROAD / CEED BY TAKING LEFT TO JOIN WIMPY ROAD TO PO ARY SCHOOL THEN PROCEED BACK TO ORANGE G KHUNGO, AYTETHABA ZUNGU AND LIVETHU GUME ES ROAD AND TAKE LEFT HAND SIDE ON THE ROBO TO OKUHLE LUSHABA AND YONDELELA QAVISO TO ING MEMORIAL ROAD ON CIRCLE I TAKE RIGHT TO D TOD ROP AMANDA LUSHABA AND YONELA JACA A DON I START AT 14:30 FROM PORT SHEPSTONE SEN	6 NEXT GG CEM RT SHEPSTONE LALA AND SIMPI ARU, I PROCEEC JUCTION AND ' APHELELE ZAN- IELA JACA, PRO PICK UP AYETH ONE, AT MERLW OOD ROAD AND OT MARBUNG TI ROP ESINAKO M ROVE OSCAR EDE TO R A ANG T I PROCEED AN JAI HIND PRIM. JAI HIND PRIM. NE PRIMARY TI JOIN RAYNOLD T PORT SHEPSTI JIOR PRIMARY TI	IETRY, THE TRANSPORTATION STARTS FROM 6:15 AT , THE FIRST NINE CHILDREN IN THE TRANSPORT ARE MY FOUR HIWE NAKIN, THE OTHER FIVE ARE YONDELLE IA GAYISO, AMANDA) WITH D1116 ROAD GG MURCHISON PASS LINDOKUHLE TUCK TURM RIGHT TO EZITENDENI EZINTSHA AND PICK UP MHLELI GWA THEN I PROCEED TO TURN RIGHT AT THE CORNER ROAD OF CEED AND JOIN THE D1116 ROAD AND PASS EZIPHAKAMISE IABA ZUNGU ON THE LEFT, PROCEED ON D1116 AT THE END OF IOOD ROBOT I TURN TO LEFT TO ROAD GOING TO MERLWOOD D TAKE LEFT TO JOIN THE N2 ROAD AND AT THE MARBURG ROBOT O DROP SIMPHIWE NAKIN, NGCEBO KHAN AND SIPHELELE IADLALA, MHLELIMEMELA AND CHULUMANCI MDITSHWATO ORCHERS ROAD TO DROP APHELELE ZANGWA, NGCWETI KHAN, ER PRIMARY SCHOOL, I PROCEED BACK TO ORANGE GROVE UD JOIN ANDREASEN STREET THEN TAKE RIGHT TO ALBERSVILLE ARY, I THEN PROCEED ON THE ALBERSTVILLE ROAD AND TURN D TORP SINDH DONGS THE VERY SAME ROUTE THAT I WAS USING SA SPER PICKING SCHEDULE IN THE MORNING. I FINISH

		transport Department: Transport Province of KwaZulu-Natal		GAZETTE LGKZNG46-2023-FEB REGION: ALL	
1)	Application Nun	nber: APP0149763	2)	Gazette Number: LGKZNG46-2023-FEB	
3)	Applicant: XA M ID NO. 72020359 Association: ST		4)	Applicant Address: P.O BOX 4555 KWADUKUZA 4450	
5)	Existing Licence ID NO. NOT APF	B Holder: NOT APPLICABLE LICABLE	6)	Existing Licence Holder Address: NOT APPLICABLE	
7)	Type of applicat	ion: NEW OPERATING LICENCE	8)	Operating Licence Number: NOTAVAILABLE	
9)	Vehicle Type: M	INIBUS	10)	1 X 15 (SEATED) + 0 (STANDING)	
11)	Region: ILEMBE				
12.1	FROM STANGER GLEDOWMILL R PASS MTUNZINI PROCEED AND	OAD, TURN LEFT INTO R102 PASSING MANDINI ,G , PASS EMPANGENI USING R102 JOIN N2 TO MTUB	INGINDLOVU AND BATUBA PASS HLU 'ENI AND DROP OF	EET, TURN LEFT INTO BALCOMB STREET, TURN RIGHT INTO TURN LEFT INTO R66, TURN RIGHT INTO R102 TO MTHUNZINI, HLUWE, PASS MKHUZE, TURN RIGHT INTO P522/1 PASS JOZINI F PASSENGERS PROCEED AND JOIN R22, PROCEED UNTIL ASSENGERS AND BACK TO STANGER TAXI RANK)	
12.2	FROM STANGEF ROAD, TURN RIC SHAKASKRAAL I SIZANI SCHOOL PROCEED AND PICK UP PASSEI CALTEX GARAG TO STANGER TA PASS UMHLALI	3HT INTO R102 PASS NTSHAWINI, MELLVILLE, GRO RAILWAY STATION (PICK AND DROP) PROCEED A PASS SHELL GARAGE, PASS SALT ROCK HOTEL FURN RIGHT INTO COMPENSATION BEACH BOULE VGERS), RETURN USING COMPENSATION BEACH E PROCEED TO A TRAFFIC CIRCLE AND TURN LEF XI RANK USING BALLITO DRIVE TURN LEFT TO JC	DUTVILLE START F ND TURN LEFT IN JOIN DOLPHIN CF VARD ROAD PRO ROAD , TURN LEF TI INTO BALLITO B IN N2 PROCEED T N JOIN ALBERT LU	RN LEFT INTO BALCOMB STREET, TURN RIGHT INTO GLEDOWMILL PICKING UP AND DROPPING OFF AT ETETE PROCEED TO TO SALT ROCK ROAD CROSS N2 FREEWAY PROCEED PASS RESCENT ROAD, JOIN OCEAN DRIVE, JOIN DOLPHIN CRESCENT CEED AND TURN INTO TAXI STOP NEXT TO SPAR (DROP OFF AND T TO JOIN HAWKINS ROAD, LEFT INTO BALLITO DRIVE PASS USINESS PARK (DROP OFF AND DICK UP PASSSENGERS) RETURN TURN LEFT TO JOIN SALT ROCK ROAD, TURN RIGHT TO JOIN R102 ITHULI STREET, TURN RIGHT INTO BALCOMB STREET AND TURN	
12.3	22027Q22068T10	191820 - STANGER TO PIETERMARITZBURG.	,		
	STREET, TURN F AND PROCEED LEFT TO BHAME	RIGHT INTO MAHTMA GHANDI STREET WHICH BEC WITH R74 PROCEED AND TURN LEFT INTO R33 PR	COMES ALBERT LU COCEED PASSING A ROAD BECOMIN	ET, TURN RIGHT INTO BALCOMB STREET, TURN LEFT INTO CATO ITHULI STREET, JOIN R74, PASS MAPHUMULO, PASS KRANSKOP SEVEN OAK, PASS NEW HANOVER PROCEED WITH R33 AND TURN G CHURCH STREET TURN LEFT TO PIETERMARITZBURG TAXI SAME ROUTE).	
12.4	22027Q2206W10	0191815 - STANGER TO DARNALL			
	GLEDOWMILL R	DAD, TURN LEFT INTO R102 TURN LEFT INTO D159	O CROSS RAILWAY	EET, TURN LEFT INTO BALCOMB STREET, TURN RIGHT INTO BRIDGE (PICK AND DROP PASSENGERS) PROCEED AND TURN ASSENGERS AT THE CORNER OF NALLAH AND SAMARDEE ROAD	
12.5	22027Q2209QU1	0191818 - STANGER TO MANDENI.			
	ROAD, TURN LE PROCEED AND	FT TO JOIN R102 PROCEED PASSING NEWGEUDE	LAND, DARNAL, ZI T AT THE SET OF F	RN LEFT INTO BALCOMB STREET, TURN RIGHT INTO GLEDOWMILL NKWAZI, FORT PEARSON TUGELA, TURN LEFT TO JOIN D258 ROBOTS, PROCEED AND TURN LEFT INTO MANDENI TAXI RANK, NG THE SAME ROUTE.	
12.6	22027Q220HJ00	197122 - STANGER TO BALLITO BAY.			
	FROM STANGER TAXI RANK AT THE CORNER OF CATO AND BALCOMB STREET, TURN LEFT INTO BALCOMB STREET, TURN RIGHT INTO GLEDOWMILL ROAD, TURN RIGHT INTO R102 PASS NTSHAWINI, MELLVILLE, GROUTVILLE START PICKING UP AND DROPPING OFF AT ETETE PROCEED TO SHAKASKRAAL RAILWAY STATION (PICK AND DROP). PROCEED AND TURN LEFT INTO SALT ROCK ROAD CROSS N2 FREEWAY PROCEED PASS SIZANI SCHOOL, PASS SHELL GARAGE, PASS SALT ROCK HOTEL JOIN DOLPHIN CRESCENT ROAD JOIN OCEAN DRIVE, JOIN DOLPHIN CRESCENT PROCEED AND TURN RIGHT INTO COMPENSATION BEACH BOULEVARD ROAD PROCEED AND TURN INTO TAXI STOP NEXT TO SPAR (DROP OFF AND PICK UP PASSENGERS), RETURN USING COMPENSATION BEACH BOULEVARD ROAD PROCEED AND TURN INTO TAXI STOP NEXT TO SPAR (DROP OFF AND PICK UP PASSENGERS), RETURN USING COMPENSATION BEACH ROAD, TURN LEFT TO JOIN HAWKINS ROAD, LEFT INTO BALLITO DRIVE PASS CALTEX GARAGE PROCEED TO A TRAFFIC CIRCLE AND TURN LEFT INTO BALLITO BUSINESS PARK (DROP OFF AND PICK UP PASSENGERS) RETURN TO STANGER TAXI RANK USING BALLITO DRIVE TURN LEFT TO JOIN N2 PROCEED TURN LEFT TO JOIN SALT ROCK ROAD, TURN RIGHT TO JOIN R102 PASS UMHLALI POLICE STATION, PASS STANGER POLICE STATION JOIN ALBERT LUTHULI STREET, TURN RIGHT INTO BALCOMB STREET AND TURN LEFT INTO STANGER TAXI RANK (DROP OFF AND PICK UP PASSENGERS).				
12.7	FROM STANGER STATION JOIN R		RN RIGHT INTO NI	HEF ALBERT STREET PROCEED STANGER PASSING POLICE SHAWINI AREA THEN LEFT AT MAGANGA COTTAGE TO DROP AND	
12.8	FROM STANGEF			2, TURN LEFT BEFORE PASSING GROUTVILLE HIGH SCHOOL THEN GERS AND RETURN TO STANGER TAXI RANK ON THE SAME	
12.9	FROM STANGER MILL ROAD PAS	SING GLEDOW SUGAR MILL DROP OFF PASSENGE	ERS TO GLEDOW M	LEDOW MILL ROAD CROSS R102 THEN PROCEED ALONG GLEDOW MINI MARKET AND DROP OFF AND PICK UP PASSENGERS RS AND RETURN TO STANGER TAXI RANK IN THE SAME ROUTE.	
12.10	FROM STANGER PROCEED TO BI	YTHEDALE BEACH TO DROP OFF AND PICK UP P		OW MILL ROAD TURN LEFT INTO R102 TURN RIGHT INTO R74 RETURN TO STANGER TAXI RANK ON THE SAMEROUTE.	
12.11	KZNNRCBC601NS112456 - STANGER TO NEWGEELERLAND FROM STANGER TAXI RANK LEFT BALCOMB STREET, TURN RIGHT TO GLEDOW MILL ROAD TURN RIGHT TO R102 TURN RIGHT INTO NEW GEELERLAND AND DROP OFF AND PICK UP PASSENGERS AND RETURN TO STANGER TYAXI RANK ON THE SAME ROUTE.				

ð		transport Department:	GAZETTE LGKZNG46-2023-FEB
R	Alanang Sunt	Transport Province of KwaZulu-Natal	REGION: ALL
12.12	FROM STANGE MAHATMA GAN INTO SHAKAVIL	DI ROAD TURN RIGHT INTO CATO STREET ALONG SH	LEFT INTO GLEDOW MILL RAOD TURN RIGHT INTO KING SHAKA, TURN LEFT INTO AKAVILLE, DROP OFF PASSENGER AND PICK UP TURN LEFT TO BAUHINIA RIGHT A RIGHT TO MAFAVUKE, RIGHT TO NOBAMBA RIGHT TO MFECANE AND DROP NK ON THE SAME ROUTE.
12.13	FROM STANGE		O GLEDMILL ROAD, TURN RIGHT INTO KING SHAKA PROCEED INTO DOESBURG GERS AND RETURN TO STANGER TAXI RANK ON THE SAME ROUTE.
12.14	FROM STANGE DOESBURGH R	NS112549 - STANGER TO DORINGKOP R TAXI RANK RIGHT INTO BALCOMB STREET LEFT INT OAD, TURN LEFT TO P10 PASS SHAKAMBULA PASS EI IN TO STANGER TAXI RANK ON THE SAME ROUTE.	O GLEDOMILL ROAD, TURN RIGHT INTO KING SHAKA ROAD PROCEED ALONG IPUMELELO CLINIC LEFT INTO DORINGKOP DROP AND PICK UP PASSENGERS
12.15	FROM STANGE GROUTVILLE C		TURN RIGHT INTO R102 PROCEED ALONG R102,, TURN LEFT AND PASS CHARLOTEDALE RAILWAY STATION, TURN LEFT TO CHARLOTEDALE INFORMAL ANGER TAXI RANK ON THE SAME ROUTE.
12.16	FROM STANGE RIGHT TO R102	PASSING CRANBROOK ROAD PROCEED ALONG CRA	HIEF ALBERT STREET PROCEED PASSING STANGER POLICE STATION, TURN VBOOK ROAD AND PASS ZILUNGISELE PRIOMARY SCHOOL AND MGIGIMBE ID DROP PASSENGERS AND RETURN TO STANGER TAXI RANK ON THE SAME
12.17	FROM STANGE NOKUKHANYA		LEFT TO ALBERT LUTHULI STREET JOIN R102 PROCEED AND TURN RIGHT TO AT THE T JUNCTION PASS THE GRAVE YARD AT MELANDA TO DROP OF AND E SAME ROUTE.
12.18	FROM STANGE STRAIGHT UNT FREEWAY, TUR	IL YOU JOIN N2 SOUTH FREEWAY PROCEED AND TUR	O GLEDOW MILL ROAD, LEFT TO R102 TURN RIGHT TO JOIN R74 PROCEED N TO THE FIRST LEFT TURN OFF, TURN RIGHT TO D226 AND CROSS OVER N2 B TO ETHEMBENI TWO DROP OFF AND PICK UP PASSENGERS AND RETURN TO
12.19	FROM STANGE STATION TURN		T INTO CHIEF ALBERT LUTHULI STREET PROCEED PASSING STANGER POLICE D PASS UNDERNEATH THE BRIDGE PROCEED STRAIGHT TO TINLEY MANOR D STANGER TAXI RANK ON THE SAME ROUTE.
12.20	FROM STANGE UNTIL TURN LE		RIGHT TO GLEDOW MILL TURN LEFT TO R102 NORTH, PROCEED STRAIGHT AXWELL TURN RIGHT TO COMMERCIAL ROAD AND TURN RIGHT INTO URN TO STANGER TAXI RANK ON THE SAME ROUTE.
12.21	FROM STANGE JOIN N2 NORTH	FREEWAY PASS MTHUNZINI TOLL PLAZA, PROCEED	GHT INTO GLEDOW MILL ROAD LEFT INTO R102 RIGHT INTO R74 PROCEED TO UNTIL TURN RIGHT TO JOIN TO JOIN R618 TURN LEFT TO INYATHI ROAD AND RETURN TO STANGER TAXI RANK ON THE SAME ROUTE.
12.22	FROM STANGE INTO R74 PASS TURN LEFT TO	STANGER KEARSENEY, DROP OFF PASSENGERS PA	N LEFT TO GLEDOW MILL TURN RIGHT INTO KING SHAKA STREET TURN LEFT SS KWANYONGO SPAZA SHOP AT MADUNDUBE AND DROP OF PASSENGERS IAMBINI STOP AT MADUNDUBE, DROP OFF AND PICK UP AT RETURN TO
12.23	FROM STANGE		TO GLEDOW MILL ROAD, TURN RIGHT TO KING SHAKA ROAD PROCEED ALONG PASSENGERS AND RETURN TO STANGER TAXI RANK ON THE SAME ROUTE.
12.24	FROM STANGE STATION, TURN	NS112921 - STANGER TO DRIEFONTEIN R TAXI RANK, RIGHT BALCOMBE STREET, TURN LEFT I RIGHT TO R102 PROCEED ALONG R102, TURN RIGHT NGERS AND RETURN TO STANGER TAXI RANK ON TH	TO CHIEF ALBERT LUTHULI STREET PROCEED PASSING STANGER POLICE ON COMPENSATION ROAD PROCEED TO DRIEFONTEIN TAXI RANK DROP AND E SAME ROUTE.
12.25	FROM STANGE ALONG R102 TU	JRN LEFT SALT ROCK ROAD AND CROSSOVER N2 FRE ERS PASSING CBD TO BP GARAGE TO SHEFIELD BEAG	RIGHT TO GLEDOW MILL ROAD PROCEED AND TURN RIGHT TO JOIN R102 EWAY INTO SHEFIELD BEACH ROAD PROCEED SHEFIELD BEACH ROAD DROP 2H DROP OFF AND PICK UP PASSENGERS AND RETURN TO STANGER TAXI RANK
12.26	FROM STANGE R74, PROCEED		N LEFT INTO GLEDOW MILL ROUTE, RIGHT INTO KING SHAKA STREET LEFT INTO OWN TAXI RANK DROP OFF AND PICK UP PASSENGERS RETURN TO STANGER
12.27	FROM STANGE		FT INTO CHIEF ALBERT LUTHULI PROCEED PASSING STANGER POLICE STATION F AND PICK UP PASSENGER AND RETURN TO STANGER TAXI RANK ON THE
12.28	FROM STANGE R102 TURN RIG		T INTO CHIEF ALBERT STREET PASSING STANGER POLICE STATION TURN INTO LEFT PROCEED TO SHOMBELA TOWNSHIP DROP OFF AND PICK UP PASSENGER
2.29	KZNNRCBC6011 FROM STANGE R102 TURN RIG	NS113169 - STANGER TO NKOBONGO R TAXI RANK TURN INTO BALCOMB STREET TURN LEF	T INTO CHIEF ALBERT STREET PASSING STANGER POLICE STATION TURN INTO TOWNSHIP DROP OFF AND PICK UP PASSENGER AND RETURN TO STQANGER
12.30	KZNNRCBC6011 FROM STANGE R102 INTO SHA	NS113200 - STANGER TO SHAKASKRAAL (NKOBONGO R TAXI RANK TURN INTO BALCOMB STREET TURN LEF	T INTO CHIEF ALBERT STREET PASSING STANGER POLICE STATION TURN INTO OCEED TO NKOBONGO TOWNSHIP DROP OFF AND PICK UP PASSENGER AND

		transport Department: Transport Province of KwaZulu-Nat	al	GAZETTE LGKZNG46-2023-FEB REGION: ALL
12.31 KZNNRCBC601NS113231 - STANGER TO GROUTVILLE FROM STANGER TAXI RANK TURN INTO BALCOMB STREET TURN LEFT INTO CHIEF ALBERT STREET PASSING STANGER POLICE STATIONTURN RIG TO JOIN R102 PASSING NONHLEVU HIGH SCHOOL AT GROUTVILLE DROP OFF AND PICK UP PASSENGER AND TURN RIGHT TO D393 AT GROUTVILLI DROP OFF AND PICK UP PASSENGES AND RETURN TO STANGER TAXI RANK ON THE SAME ROUTE.				
	FROM STANGER	PROCEED NYATHIKAZI PROCEED T	TREET TURN RIGHT GELDOW MILL ROAD, TURN LE O NYATHIKAZI DROP OFF AND PICK UP PASSENGE	
12.33	KZNNRCBC601N	S113479 - STANGER TO HLOMENDLI	NI.	

FROM STANGER TAXI RANK TURN LEFT INTO BALCOMB STREET TURN RIGHT INTO GLEDOW MILL ROAD, TURN LEFT INTO R102 PROCEED, TURN LEFT BDWOOD ROAD PASS BP GARAGE PROCEED HLOMENDLINI TOWNSHIP DROP OF AND PICK UP PASSENGERS AND RETURN TO STANGER TAXI RANK ON THE SAME ROUTE.

×.	24	two non out		0.4.75775	
ð		transport Department:		GAZETTE LGKZNG46-2023-FEB	
2		Transport		REGION: ALL	
	ARADING STATE	Province of KwaZulu-Natal		REGION: ALL	
1)	••	mber: APP0149777	2)	Gazette Number: LGKZNG46-2023-FEB	
3)	Applicant: MH (ID NO. 7612075	363080	4)	Applicant Address: P O BOX 4555	
	Association: SI	FANGER TAXI OWNERS ASSOCIATION		KWADUKUZA	
5)	Existing Licenc ID NO. NOT APP	e Holder: NOT APPLICABLE PLICABLE	6)	4450 Existing Licence Holder Address: NOT APPLICABLE	
7)	Type of applica	tion: NEW OPERATING LICENCE	8)	Operating Licence Number: NOTAVAILABLE	
9)	Vehicle Type: N		10)	1 X 15 (SEATED) + 0 (STANDING)	
11)	Region: ILEMBE				
12.1	FROM STANGEI GLEDOWMILL R PASS MTUNZIN PROCEED AND MANGUZI THEN	COAD, TURN LEFT INTO R102 PASSING MANDINI I, PASS EMPANGENI USING R102 JOIN N2 TO MTI TURN RIGHT INTO P55/2 PROCEED TO OPHOND I TURN RIGHT INTO MANGUZI TAXI RANK (DROP	,GINGINDLOVU AND UBATUBA PASS HLU WENI AND DROP OF	EET, TURN LEFT INTO BALCOMB STREET, TURN RIGHT INTO TURN LEFT INTO R66, TURN RIGHT INTO R102 TO MTHUNZINI, HLUWE, PASS MKHUZE, TURN RIGHT INTO P522/1 PASS JOZINI F PASSENGERS PROCEED AND JOIN R22, PROCEED UNTIL ASSENGERS AND BACK TO STANGER TAXI RANK)	
12.2	FROM STANGEI ROAD, TURN RI SHAKASKRAAL SIZANI SCHOOL PROCEED AND PICK UP PASSE CALTEX GARAG TO STANGER T. PASS UMHLALI	GHT INTO R102 PASS NTSHAWINI, MELLVILLE, G RAILWAY STATION (PICK AND DROP) PROCEEL , PASS SHELL GARAGE, PASS GALT ROCK HOTE TURN RIGHT INTO COMPENSATION BEACH BOU NGERS), RETURN USING COMPENSATION BEAC BE PROCEED TO A TRAFFIC CIRCLE AND TURN L AXI RANK USING BALLITO DRIVE TURN LEFT TO .	ROUTVILLE START F) AND TURN LEFT IN 2L, JOIN DOLPHIN CF LEVARD ROAD PRO H ROAD, TURN LEF EFT INTO BALLITO E JOIN N2 PROCEED T ION JOIN ALBERT LU	RN LEFT INTO BALCOMB STREET, TURN RIGHT INTO GLEDOWMILL 'ICKING UP AND DROPPING OFF AT ETETE PROCEED TO TO SALT ROCK ROAD CROSS N2 FREEWAY PROCEED PASS RESCENT ROAD, JOIN OCEAN DRIVE, JOIN DOLPHIN CRESCENT CEED AND TURN INTO TAXI STOP NEXT TO SPAR (DROP OFF AND T TO JOIN HAWKINS ROAD, LEFT INTO BALLITO DRIVE PASS IUSINESS PARK (DROP OFF AND PICK UP PASSENGERS) RETURN 'URN LEFT TO JOIN SALT ROCK ROAD, TURN RIGHT TO JOIN R102 ITHULI STREET, TURN RIGHT INTO BALCOMB STREET AND TURN	
12.3	22027Q22068T1	0191820 - STANGER TO PIETERMARITZBURG.			
	STREET, TURN AND PROCEED LEFT TO BHAM	RIGHT INTO MAHTMA GHANDI STREET WHICH BI WITH R74 PROCEED AND TURN LEFT INTO R33 F	ECOMES ALBERT LU PROCEED PASSING ALA ROAD BECOMIN	ET, TURN RIGHT INTO BALCOMB STREET, TURN LEFT INTO CATO ITHULI STREET, JOIN R74, PASS MAPHUMULO, PASS KRANSKOP SEVEN OAK, PASS NEW HANOVER PROCEED WITH R33 AND TURN G CHURCH STREET TURN LEFT TO PIETERMARITZBURG TAXI SAME ROUTE).	
12.4	22027Q2206W100191815 - STANGER TO DARNALL				
	GLEDOWMILL R	OAD, TURN LEFT INTO R102 TURN LEFT INTO D1	59 CROSS RAILWAY	EET, TURN LEFT INTO BALCOMB STREET, TURN RIGHT INTO BRIDGE (PICK AND DROP PASSENGERS) PROCEED AND TURN ASSENGERS AT THE CORNER OF NALLAH AND SAMARDEE ROAD	
12.5	22027Q2209QU	10191818 - STANGER TO MANDENI.			
	ROAD, TURN LE PROCEED AND DROP OFF PAS	EFT TO JOIN R102 PROCEED PASSING NEWGEUD TURN RIGHT INTO P459 PROCEED AND TURN LE SENGERS AND PICK UP PASSENGERS TO STAN	ELAND, DARNAL, ZI	RN LEFT INTO BALCOMB STREET, TURN RIGHT INTO GLEDOWMILL NKWAZI, FORT PEARSON TUGELA, TURN LEFT TO JOIN D258 ROBOTS, PROCEED AND TURN LEFT INTO MANDENI TAXI RANK, NG THE SAME ROUTE.	
12.6		197122 - STANGER TO BALLITO BAY.			
	FROM STANGER TAXI RANK AT THE CORNER OF CATO AND BALCOMB STREET, TURN LEFT INTO BALCOMB STREET, TURN RIGHT INTO GLEDOWMILL ROAD, TURN RIGHT INTO R102 PASS NTSHAWINI, MELLVILLE, GROUTVILLE START PICKING UP AND DROPPING OFF AT ETETE PROCEED TO SHAKASKRAAL RAILWAY STATION (PICK AND DROP) PROCEED AND TURN LEFT INTO SALT ROCK ROAD CROSS N2 FREEWAY PROCEED PASS SIZANI SCHOOL, PASS SHELL GARAGE, PASS SALT ROCK HOTEL ,JOIN DOLPHIN CRESCENT ROAD ,JOIN OCEAN DRIVE, JOIN DOLPHIN CRESCENT PROCEED AND TURN RIGHT INTO COMPENSATION BEACH BOULEVARD ROAD PROCEED AND TURN INTO TAXI STOP NEXT TO SPAR (DROP OFF AND PICK UP PASSENGERS), RETURN USING COMPENSATION BEACH ROAD, TURN LEFT INTO BALLITO DINI HAWKINS ROAD, LEFT INTO BALLITO DRIVE PASS CALTEX GARAGE PROCEED TO A TRAFFIC CIRCLE AND TURN LEFT INTO BALLITO BUSINESS PARK (DROP OFF AND PICK UP PASSENGERS) RETURN TO STANGER TAXI RANK USING BALLITO DRIVE TURN LEFT TO JOIN NAVERT TO JOIN SALT ROCK ROAD, TURN RIGHT TO JOIN R102 PASS UMHLALI POLICE STATION, PASS STANGER POLICE STATION JOIN ALBERT LUTHULI STREET, TURN RIGHT INTO BALCOMB STREET AND TURN LEFT INTO STANGER TAXI RANK (DROP OFF AND PICK UP PASSENGERS).				
12.7	KZNNRCBC601NS112332 - STANGER TO NTSHAWINI FROM STANGER TAXI RANK TURN RIGHT TO BALCOMB STREET TURN LEFT INTO CHIEF ALBERT STREET PROCEED STANGER PASSING POLICE STATION JOIN R102 TURN RIGHT AT GLEDOW CROSSING AND TURN RIGHT INTO NTSHAWINI AREA THEN LEFT AT MAGANGA COTTAGE TO DROP AND PICK PASSENGERS AND RETURN TO STANGER TAXI RANK ON THE SAME.				
12.8	FROM STANGE	NS112363 - STANGER TO THEMBENI ONE R TAXI RANK TURN LEFT TO BALCOMB STREET 1 HEMBENI ONE (MJOSTY STOP) TO DROP OFF AN	TURN RIGHT TO R10 ID PICK UP PASSEN	2, TURN LEFT BEFORE PASSING GROUTVILLE HIGH SCHOOL THEN GERS AND RETURN TO STANGER TAXI RANK ON THE SAME	
12.9	FROM STANGE	SING GLEDOW SUGAR MILL DROP OFF PASSEN	GERS TO GLEDOW I	LEDOW MILL ROAD CROSS R102 THEN PROCEED ALONG GLEDOW MINI MARKET AND DROP OFF AND PICK UP PASSENGERS RS AND RETURN TO STANGER TAXI RANK IN THE SAME ROUTE.	
12.10	FROM STANGE			OW MILL ROAD TURN LEFT INTO R102 TURN RIGHT INTO R74 RETURN TO STANGER TAXI RANK ON THE SAMEROUTE.	
12.11	KZNNRCBC601NS112456 - STANGER TO NEWGEELERLAND FROM STANGER TAXI RANK LEFT BALCOMB STREET, TURN RIGHT TO GLEDOW MILL ROAD TURN RIGHT TO R102 TURN RIGHT INTO NEW GEELERLAND AND DROP OFF AND PICK UP PASSENGERS AND RETURN TO STANGER TYAXI RANK ON THE SAME ROUTE.				

transport GAZETTE Department: LGKZNG46-2023-FEB Transport **REGION: ALL** Province of KwaZulu-Natal KZNNRCBC601NS112487 - STANGER TO SHAKAVILLE FROM STANGER TAXI RANK TURN LEFT TO BALCOMB STREET TURN LEFT INTO GLEDOW MILL RAOD TURN RIGHT INTO KING SHAKA, TURN LEFT INTO 12.12 MAHATMA GANDI ROAD TURN RIGHT INTO CATO STREET ALONG SHAKAVILLE, DROP OFF PASSENGER AND PICK UP TURN LEFT TO BAUHUAI RIGHT INTO SHAKAVILLE STREET LEFT TO SCHOOL STREET LEFT TO MDIMA RIGHT TO MAFAVUKE, RIGHT TO NOBAMBA RIGHT TO MFECANE AND DROP OFF AND PICK UP PASSENGERS AND RETURN TO STANGER TAXI RANK ON THE SAME ROUTE. 12.13 KZNNRCBC601NS112518 - STANGER TO LINDELANI ROM STANGER TAXING STANGEN TO EINDEAN BULCOMB STREET LEFT INTO GLEDMILL ROAD, TURN RIGHT INTO KING SHAKA PROCEED INTO DOESBURG ROAD, LEFT INTO LINDELANI ROAD DROP OFF AND PICK UP PASSENGERS AND RETURN TO STANGER TAXI RANK ON THE SAME ROUTE. 12.14 KZNNRCBC601NS112549 - STANGER TO DORINGKOP AZMINGGEOUNI 12349 - STANGER TO DURINGKOF FROM STANGER TAXI RANK RIGHT INTO BALCOMB STREET LEFT INTO GLEDOMILL ROAD, TURN RIGHT INTO KING SHAKA ROAD PROCEED ALONG DOESBURGH ROAD, TURN LEFT TO P10 PASS SHAKAMBULA PASS EMPUMELELO CLINIC LEFT INTO DORINGKOP DROP AND PICK UP PASSENGERS AND RETURN ON TO STANGER TAXI RANK ON THE SAME ROUTE. KZNNRCBC601NS112580 - STANGER TO CHARLOTEDALE FROM STANGER TAXI RANK, TURN RIGHT INTO GLEDOW MILL ROAD, TURN RIGHT INTO R102 PROCEED ALONG R102,, TURN LEFT AND PASS GROUTVILLE CLINIC PASS ALDENVILLE PRIMARY SCHOOL PASS THE CHARLOTEDALE RAILWAY STATION, TURN LEFT TO CHARLOTEDALE INFORMAL SETTELMENT, PICK UP AND DROP PASSENGERS AND RETURN TO STANGER TAXI RANK ON THE SAME ROUTE. 12.15 KZNNRCBC601NS112611 - STANGER TO CRANBROOK FROM STANGER TAXI RANK RIGHT TO BALCOMB STREET LEFT TO CHIEF ALBERT STREET PROCEED PASSING STANGER POLICE STATION, TURN RIGHT TO R102 PASSING CRANBROOK ROAD PROCEED ALONG CRANBOOK ROAD AND PASS ZILUNGISELE PRIOMARY SCHOOL AND MGIGIMBE 12.16 PRIMARY SCHOOL BOTH ON THE LEFT AND AT CRANBROOK PICK AND DROP PASSENGERS AND RETURN TO STANGER TAXI RANK ON THE SAME ROUTE. 12.17 KZNNRCBC601NS112642 - STANGER TO GROUTVILLE REMINDEDGE TABLE FOR THE AND THE OFFECT OF DETAILS AND LEFT TO ALBERT LUTHULI STREET JOIN R102 PROCEED AND TURN RIGHT TO NOKUKHANYA LUTHULI STREET PASS LUTHULI MUSEUM, TURN LEFT AT THE T JUNCTION PASS THE GRAVE YARD AT MELANDA TO DROP OF AND PICK UP PASSENGERS AND RETURN TO STANGER TAXI RANK ON THE SAME ROUTE. KZNNRCBC601NS112673 - STANGER TO ETHEMBENI TWO FROM STANGER TAXI RANK TURN LEFT TO BALCOMB TURN, RIGHT TO GLEDOW MILL ROAD, LEFT TO R102 TURN RIGHT TO JOIN R74 PROCEED STRAIGHT UNTIL YOU JOIN N2 SOUTH FREEWAY PROCEED AND TURN TO THE FIRST LEFT TURN OFF, TURN RIGHT TO D226 AND CROSS OVER N2 FREEWAY, TURN TO THE FIRST RIGHT PALL LAND PASSING B&B TO ETHEMBENI TWO DROP OFF AND PICK UP PASSENGERS AND RETURN TO STANGER TAXI RANK ON THE SAME ROUTE 12.18 KZNNRCBC601NS112704 - STANGER TO TINLEY MANOR 12.19 REINFOLOGIER TAXING FOR THE TINTO BALCOMB STREET TURN LEFT INTO CHIEF ALBERT LUTHULI STREET PROCEED PASSING STANGER POLICE STATION TURN RIGHT TO JOIN R102 TURN LEFT TINLEY MANOR ROAD PASS UNDERNEATH THE BRIDGE PROCEED STRAIGHT TO TINLEY MANOR PICK UP AND DROP OFF AND PICK UP PASSENGERS AND RETURN TO STANGER TAXI RANK ON THE SAME ROUTE. KZNNRCBC601NS112735 - STANGER TO EMPANGENI FROM STANGER TAXI RANK TURN LEFT TO BALCOMB STREET TURN RIGHT TO GLEDOW MILL TURN LEFT TO R102 NORTH, PROCEED STRAIGHT UNTIL TURN LEFT TO R34 TURN RIGHT TO UNNAMED ROAD AFTER MAXWELL TURN RIGHT TO COMMERCIAL ROAD AND TURN RIGHT INTO EMPANGENI B RANK. DROP OF AND PICK UP PASSENGERS AND RETURN TO STANGER TAXI RANK ON THE SAME ROUTE. 12.20 KZNNRCBC601NS112797 - STANGER TO MTUBATUBA FROM STANGER TAXI RANK LEFT ONTO BALCOMB STREET TURN RIGHT INTO GLEDOW MILL ROAD LEFT INTO R102 RIGHT INTO R74 PROCEED TO JOIN N2 NORTH FREEWAY PASS MTHUNZINI TOLL PLAZA, PROCEED UNTIL TURN RIGHT TO JOIN TO JOIN R618 TURN LEFT TO INYATHI ROAD AND 12.21 TURN RIGHT INTO MTUBATUBA TAXI RANK, DROP OFF AND PICK UP RETURN TO STANGER TAXI RANK ON THE SAME ROUTE KZNNRCBC601NS112828 - STANGER TO ASHVILLE / MADUNDUBE FROM STANGER TAXI RANK TURN LEFT INTO BELCOMB STREET TURN LEFT TO GLEDOW MILL TURN RIGHT INTO KING SHAKA STREET TURN LEFT 12.22 TWO RT4 PASS STANGER KEARSENEY, DROP OFF PASSENGERS PASS KWANYONGO SPAZA SHOP AT MADUNDUBE AND DROP OF PASSENGERS TURN LEFT TO GLENDALE ROAD PASSING NYASENI STORE TO EMKHAMBINI STOP AT MADUNDUBE, DROP OFF AND PICK UP AT RETURN TO STANGER TAXI RANK ON THE SAME ROUTE. KZNNRCBC601NS112890 - STANGER TO SANSOSI FROM STANGER TAXI RANK LEFT TO BALCOMB STREET TURN LEFT TO GLEDOW MILL ROAD, TURN RIGHT TO KING SHAKA ROAD PROCEED ALONG DOESBURG ROAD TURN LEFT TO SANSOSI PICK UP AND DROP OFF PASSENGERS AND RETURN TO STANGER TAXI RANK ON THE SAME ROUTE. 12.23 12.24 KZNNRCBC601NS112921 - STANGER TO DRIEFONTEIN FROM STANGER TAXING RANK, RIGHT BALCOMBE STREET, TURN LEFT TO CHIEF ALBERT LUTHULI STREET PROCEED PASSING STANGER POLICE STATION, TURN RIGHT TO R102 PROCEED ALONG R102, TURN RIGHT ON COMPENSATION ROAD PROCEED TO DRIEFONTEIN TAXI RANK DROP AND PICK UP PASSENGERS AND RETURN TO STANGER TAXI RANK ON THE SAME ROUTE 12.25 KZNNRCBC601NS112952 - STANGER TO SHEFIELD FROM STANGER TAXI RANK TURN LEFT TO BALCOMB STREET TURN RIGHT TO GLEDOW MILL ROAD PROCEED AND TURN RIGHT TO JOIN R102 ALONG R102 TURN LEFT SALT ROCK ROAD AND CROSSOVER N2 FREEWAY INTO SHEFIELD BEACH ROAD PROCEED SHEFIELD BEACH ROAD DROP OFF PASSENGERS PASSING CBD TO BP GARAGE TO SHEFIELD BEACH DROP OFF AND PICK UP PASSENGERS AND RETURN TO STANGER TAXI RANK ON THE SAME ROUTE KZNNRCBC601NS112983 - STANGER TO GREYTOWN 12.26 RFOM STANGER TAXI RANK TURN LEFT INTO BELCOMB STREET TURN LEFT INTO GLEDOW MILL ROUTE, RIGHT INTO KING SHAKA STREET LEFT INTO R74, PROCEED AND TURN LEFT INTO DURBAN STREET INTO GREYTOWN TAXI RANK DROP OFF AND PICK UP PASSENGERS RETURN TO STANGER TAXI RANK ON THE SAME ROUTE. KZNNRCBC601NS113076 - STANGER TO TETE FROM STANGER TAXI RANK TURN INTO BALCOMB STREET TURN LEFT INTO CHIEF ALBERT LUTHULI PROCEED PASSING STANGER POLICE STATION TURN RIGHT R102 PROCEED TUR4 RIGHT TETE TOWNSHIP DROP OFF AND PICK UP PASSENGER AND RETURN TO STANGER TAXI RANK ON THE 12.27 SAME ROUTE KZNNRCBC601NS113138 - STANGER TO SHOMBELA FROM STANGER TAXI RANK TURN INTO BALCOMB STREET TURN LEFT INTO CHIEF ALBERT STREET PASSING STANGER POLICE STATION TURN INTO 12.28 R102 TURN RIGHT TO ZIHLABATHINI PASSING LLOYD SCHOOL TURN LEFT PROCEED TO SHOMBELA TOWNSHIP DROP OFF AND PICK UP PASSENGER AND RETURN TO STANGER TAXI RANK ON THE SAME ROUTE. KZNNRCBC601NS113169 - STANGER TO NKOBONGO 12.29 FROM STANGER TAXI RANK TURN INTO BALCOMB STREET TURN LEFT INTO CHIEF ALBERT STREET PASSING STANGER POLICE STATION TURN INTO R102 TURN RIGHT INTO CEMETERY ROAD PROCEED TO NKOBONGO TOWNSHIP DROP OFF AND PICK UP PASSENGER AND RETURN TO STQANGER TAXI RANK ON THE SAME ROUTE. KZNNRCBC601NS113200 - STANGER TO SHAKASKRAAL (NKOBONGO) FROM STANGER TAXI RANK TURN INTO BALCOMB STREET TURN LEFT INTO CHIEF ALBERT STREET PASSING STANGER POLICE STATION TURN INTO R102 INTO SHAKASKRAAL CBD TURN RIGHT INTO SCHOOL ROAD PROCEED TO NKOBONGO TOWNSHIP DROP OFF AND PICK UP PASSENGER AND RETURN TO STANGER TAXI RANK ON THE SAME ROUTE. 12.30

		transport Department: Transport Province of KwaZulu-Natal	GAZETTE LGKZNG46-2023-FEB REGION: ALL
12.31	2.31 KZNNRCBC601NS113231 - STANGER TO GROUTVILLE FROM STANGER TAXI RANK TURN INTO BALCOMB STREET TURN LEFT INTO CHIEF ALBERT STREET PASSING STANGER POLICE STATIONTURN RIGHT TO JOIN R102 PASSING NONHLEVU HIGH SCHOOL AT GROUTVILLE DORO OFF AND PICK UP PASSENGER AND TURN RIGHT TO D393 AT GROUTVILLE DROP OFF AND PICK UP PASSENGERS AND RETURN TO STANGER TAXI RANK ON THE SAME ROUTE.		
12.32	KZNNRCBC601NS113417 - STANGER TO NYATHIKAZI FROM STANGER TAXI RANK TURN INTO BALCOMB STREET TURN RIGHT GELDOW MILL ROAD, TURN LEFT INTO R102, TURN LEFT TO DARNALL ROAD, TURN LEFT AND PROCEED NYATHIKAZI PROCEED TO NYATHIKAZI DROP OFF AND PICK UP PASSENGER AND RETURN TO STANGER TAXI RANK ON THE SAME ROUTE		
12.33	FROM STANGER	ROAD PASS BP GARAGE PROCEED HLOMEN	EET TURN RIGHT INTO GLEDOW MILL ROAD, TURN LEFT INTO R102 PROCEED, TURN DLINI TOWNSHIP DROP OF AND PICK UP PASSENGERS AND RETURN TO STANGER TAXI

		transport Department: Transport Province of KwaZulu-Natal		GAZETTE LGKZNG46-2023-FEB REGION: ALL
1)	Application Nun	nber: APP0149674	2)	Gazette Number: LGKZNG46-2023-FEB
3)	Applicant: PS KI ID NO. 78060957 Association: NC	702083	4)	Applicant Address: PO BOX 277 ESIKHAWINI 3887
5)	Existing Licence ID NO. NOT APP	e Holder: NOT APPLICABLE PLICABLE	6)	Existing Licence Holder Address: NOT APPLICABLE
7)	Type of applicat	ion: NEW OPERATING LICENCE	8)	Operating Licence Number: NOTAVAILABLE
9)	Vehicle Type: O		10)	1 X 0 (SEATED)
11)	Region: KING CI	ETSHWAYO		
12.1	H117 MKHOLWA THE VEHICLE ST ONTO MTHOMBS STREET PROCE ONTO MAQINAS CONTINUE STR/ NYEZANE STREI LEFT ONTO LIM J1901 LIMPOMPI J1921 MVULANE TURN RIGHT ON ONTO UMZWILL PROCEED THEM SECONDARY SC PICK UP 1 LEAR STREET, PROCE THE MAKE A U-T MTHIMUNYE STI SLIGHT LEFT ON MHLOBISHIYANI STREET, PROCE LEFT ONTO MM LEARNERS, TUP P106, PROCEED LEFT ONTO GRU PRIMARY SCHO	OTHI STREET, PASS THE RECREATIONAL AREA AND TURN ED STRAIGHT TO J1529 THENDELE STREET AND PICK UP 1 E STREET THEN TURN LEFT ONTO SIQOPHAMITHI STREET AIGHT TURN RIGHT ONTO MAQINASE STREET THEN TURN THEN RIGHT ONTO LWANDLE STREET, TURN RIGHT THI POMPO STREET, PROCEED STRAIGHT TO J1828 LIMPOMPC O STREET, PROCEED STRAIGHT TO J1828 LIMPOMPC O STREET AND PICK UP 1 LEARNER, MAKE A U-TURN THEN STREET TO PICK UP 2 LEARNERS, CONTINUE STRAIGHT, TURN I STREET TO PICK UP 2 LEARNERS, CONTINUE STRAIGHT, TURN I STREET THEN LEFT ONTO LDADA STREET, THEN STOP A I TURN LEFT ONTO UMZWILLI STREET THEN LEFT AGAIN C CHOOL, AT THE ROBOT INTERSECTION TURN LEFT ONTO M NER, PROCEED STRAIGHT ON MDLEBE MPUMA ROAD, TU EED STRAIGHT THEN TURN LEFT ONTO MUVUTHWAMINI ST I'URN AND PROCEED TO TURN RIGHT ONTO MUVUTHWAMINI ST REET AND STOP TO PICK UP 1 LEARNER THEN PROCEED S STREET, TURN RIGHT ONTO UMYEZANE STREET, TURN ES TREET, TURN RIGHT ONTO MASHWIDI STREET, YEZANE STREET, TURN RIGHT ONTO AMASHWIDI STREET, VEZANE STREET, TURN RIGHT ONTO AMASHWIDI STREET, VEIL STREET, TURN RIGHT ONTO AMASHWIDI STREET, NS INS I STREET, TURN RIGHT ONTO AMASHWIDI STREET, STREET, TURN RIGHT ONTO JOHN ROSS HIGHWA JNTER GULL AVENUE, THEN CONTINUE STRAIGHT AND ST OL AND DROP OFF ALL LEARNERS.	RIGHT C I LEARNE , STOP A LEFT ON EN LEFT ON STREET) STREET) STREET N PROCEIST STILL ON I RIGHT C I TH1956 DNTO INT NDLEBE N RN LEFT C TREET, S STRAIGHT AC STRAIGHT AC STRAIG STRAIGHT AC STRAIGHT AC STRAIGHT	TO UNNAMED ROAD, PROCEED STRAIGHT, TURN LEFT ONTO ONTO MDLEBE NTSHONA ROAD, PROCEED STRAIGHT THEN TURN F AND PICK UP 1 LEARNER CONTINUE STRAIGHT AND STOP AT ED, TURN LEFT ONTO MVULANI STREET CONTINUE THE STOP AT MVULANE STREET TURN LEFT ONTO LIMPOMPO STREET THEN SNTO THOKOZANI STREET, PROCEED STRAIGHT TURN RIGHT LDADA STREET AND PICK UP 1 LEARNER MAKE A U-TURN OKOZO STREET, CONTINUE STRAIGHT, PASS LKHANDLELA IPUMA ROAD, CONTINUE THEN STOP AT MDONDO RESIDENCE TO DNTO SIGQIKISOMKHOVU STREET THEN RIGHT ONTO MGUGUDE EN TURN RIGHT ONTO MTHIMUNYE STREET, PROCEED TO H27TG T, TURN RIGHT ONTO MTHIMUNYE STREET, PROCEED AND TAKE A STREET AND PICK UP 1 LEARNEE CONTINUE STRAIGHT STILL ON GAIN ONTO MTHOLE STEET, THEN LEFT ONTO UMJIKIJOLO AKE A U-TURN THEN TURN RIGHT ONTO MTHOLE STREET THEN D STRAIGHT AND DON UMYEZANE STREET AGAIN THEN TURN TRAIGHT AND STOP AT 1140 UZAVOLO STREET AND PICK UP 2 STRIET AND STOP AT 1140 UZAVOLO STREET AND PICK UP 2 E NTSHONA ROAD, PASS ROBOT INTERSETCIND, TURN TIRN TURN TRAIGHT AND STOP AT 1140 UZAVOLO STREET AND PICK UP 2 E NTSHONA ROAD, PASS ROBOT INTERSETCIND, TURN LEFT ONTO PROCEED STRAIGHT AND PASS SOUTH32 AND RBCT, THEN TURN

		transport Department: Transport Province of KwaZulu-Natal		GAZETTE LGKZNG46-2023-FEB REGION: ALL	
1)	Application Num	ber: APP0149832	2)	Gazette Number: LGKZNG46-2023-FEB	
3)	Applicant: VM N ID NO. 72070161 Association: ST		4)	Applicant Address: P O BOX 4555 KWADUKUZA 4450	
5)	Existing Licence ID NO. NOT APP	• Holder: NOT APPLICABLE LICABLE	6)	Existing Licence Holder Address: NOT APPLICABLE	
7)	Type of applicat	ion: NEW OPERATING LICENCE	8)	Operating Licence Number: NOTAVAILABLE	
9)	Vehicle Type: M	NIBUS	10)	1 X 15 (SEATED) + 0 (STANDING)	
11)	Region: ILEMBE				
12.1	FROM STANGER GLEDOWMILL RO PASS MTUNZINI, PROCEED AND T	DAD, TURN LEFT INTO R102 PASSING MANDINI ,GI PASS EMPANGENI USING R102 JOIN N2 TO MTUB/ TURN RIGHT INTO P55/2 PROCEED TO OPHONDWE	NGINDLOVU AND ATUBA PASS HLU ENI AND DROP OF	REET, TURN LEFT INTO BALCOMB STREET, TURN RIGHT INTO TURN LEFT INTO R66, TURN RIGHT INTO R102 TO MTHUNZINI, IHLUWE, PASS MKHUZE, TURN RIGHT INTO P522/1 PASS JOZINI F PASSENGERS PROCEED AND JOIN R22, PROCEED UNTIL ASSENGERS AND BACK TO STANGER TAXI RANK)	
12.2	MANGUZI THEN TURN RIGHT INTO MANGUZI TAXI RANK (DROP OFF AND PICK UP PASSENGERS AND BACK TO STANGER TAXI RANK) 22027Q2202HJ00191826 - STANGER TO BALLITO BAY. FROM STANGER TAXI RANK AT THE CORNER OF CATO AND BALCOMB STREET, TURN LEFT INTO BALCOMB STREET, TURN RIGHT INTO GLEDOWMILL ROAD, TURN RIGHT INTO R102 PASS NTSHAWINI, MELLVILLE, GROUTVILLE START PICKING UP AND DROPPING OFF AT ETETE PROCEED TO SHAKASKRAAL RAILWAY STATION (PICK AND DROP) PROCEED AND TURN LEFT INTO SALT ROCK ROAD CROSS N2 FREEWAY PROCEED PASS SIZANI SCHOOL, PASS SHELL GARAGE, PASS SALT ROCK HOTEL, JOIN DOLPHIN CRESCENT ROAD, JOIN OCEAND ROIN DOLPHIN CRESCENT PROCEED AND TURN RIGHT INTO COMPENSATION BEACH BOULEVARD ROAD PROCEED AND TURN INTO TAXI STOP NEXT TO SPAR (DROP OFF AND PICK UP PASSENGERS), RETURN USING COMPENSATION BEACH ROAD, TURN LEFT TO JOIN HAWKINS ROAD, LEFT INTO BALLITO DRIVE PASS CALTEX GARAGE PROCEED TO A TRAFFIC CIRCLE AND TURN LEFT INTO BALLITO BUSINESS PARK (DROP OFF AND PICK UP PASSENGERS) RETURN TO STANGER TAXI RANK USING BALLITO DRIVE TURN LEFT TO JOIN N2 PROCEED TURN LEFT TO JOIN SALT ROCK ROAD, TURN RIGHT TO JOIN R102 PASS UMHLALI POLICE STATION, PASS STANGER POLICE STATION JOIN N2 PROCEED TURN LEFT TO JOIN SALT ROCK ROAD, TURN RIGHT TO JOIN R102 PASS UMHLALI POLICE STATION, PASS STARGER POLICE STATION JOIN ALBERT LUTHULI STREET, TURN RIGHT INTO BALCOMB STREET AND TURN LEFT INTO STANGER TAXI RANK (DROP OFF AND PICK UP PASSENGERS).				
12.3		191820 - STANGER TO PIETERMARITZBURG.	102.10).		
	FROM STANGER TAXI RANK RIGHT AT THE CORNER OF CATO AND BALCOMB STREET, TURN RIGHT INTO BALCOMB STREET, TURN LEFT INTO CATO STREET, TURN RIGHT INTO MAHTMA GHANDI STREET WHICH BECOMES ALBERT LUTHULI STREET, JOIN R74, PASS MAPHUMULO, PASS KRANSKOP AND PROCEED WITH R74 PROCEED AND TURN LEFT INTO R33 PROCEED PASSING SEVEN OAK, PASS NEW HANOVER PROCEED WITH R33 AND TURN LEFT TO BHAMBATHA ROAD WHICH BECOMES DR CHOTA MOTALA ROAD BECOMING CHURCH STREET TURN LEFT TO PIETERMARITZBURG TAXI RANK (DROP OFF AND PICK UP PASSENGERS TO STANGER TAXI RANK USING THE SAME ROUTE).				
12.4	FROM STANGER			EET, TURN LEFT INTO BALCOMB STREET, TURN RIGHT INTO	
	RIGHT, CROSS A	BRIDGE TOWARDS HULLET SUGARMILL DROP OF	FF AND PICK UP F	/ BRIDGE (PICK AND DROP PASSENGERS) PROCEED AND TURN ASSENGERS AT THE CORNER OF NALLAH AND SAMARDEE ROAD	
12.5	22027Q2209QU1	0191818 - STANGER TO MANDENI.			
	ROAD, TURN LEI PROCEED AND T	T TO JOIN R102 PROCEED PASSING NEWGEUDEL	AND, DARNAL, ZI AT THE SET OF I	RN LEFT INTO BALCOMB STREET, TURN RIGHT INTO GLEDOWMILL NKWAZI, FORT PEARSON TUGELA, TURN LEFT TO JOIN D258 ROBOTS, PROCEED AND TURN LEFT INTO MANDENI TAXI RANK, NG THE SAME ROUTE.	
12.6	22027Q220HJ001	97122 - STANGER TO BALLITO BAY.			
	FROM STANGER TAXI RANK AT THE CORNER OF CATO AND BALCOMB STREET, TURN LEFT INTO BALCOMB STREET, TURN RIGHT INTO GLEDOWMILL ROAD, TURN RIGHT INTO R102 PASS NTSHAWINI, MELLVILLE, GROUTVILLE START PICKING UP AND DROPPING OFF AT ETETE PROCEED TO SHAKASKRAAL RAILWAY STATION (PICK AND DROP) PROCEED AND TURN LEFT INTO SALT ROCK ROAD CROSS N2 FREEWAY PROCEED PASS SIZANI SCHOOL, PASS SHELL GARAGE, PASS SALT ROCK HOTEL, JOIN DOLPHIN CRESCENT ROAD, JOIN OCEAN DRIVE, JOIN DOLPHIN CRESCENT PROCEED AND TURN RIGHT INTO COMPENSATION BEACH BOULEVARD ROAD PROCEED AND TURN INTO TAXI STOP NEXT TO SPAR (DROP OFF AND PICK UP PASSENGERS), RETURN USING COMPENSATION BEACH BOULEVARD ROAD PROCEED AND TURN INTO TAXI STOP NEXT TO SPAR (DROP OFF AND PICK UP PASSENGERS), RETURN USING COMPENSATION BEACH ROAD, TURN LEFT TO JOIN HAWKINS ROAD, LEFT INTO BALLITO DRIVE PASS CALTEX GARAGE PROCEED TO A TRAFFIC CIRCLE AND TURN LEFT INTO BALLITO BUSINESS PARK (DROP OFF AND PICK UP PASSENGERS), RETURN TO STANGER TAXI RANK USING BALLITO DRIVE TURN LEFT TO JOIN ALBERT LUTHULI STREET , TURN RIGHT INTO BALCOMB STREET AND TURN LEFT INTO STANGER TAXI RANK (DROP OFF AND PICK UP PASSENGERS).				
12.7	FROM STANGER STATION JOIN R		RN RIGHT INTO N	HIEF ALBERT STREET PROCEED STANGER PASSING POLICE ISHAWINI AREA THEN LEFT AT MAGANGA COTTAGE TO DROP AND	
12.8	FROM STANGER			2, TURN LEFT BEFORE PASSING GROUTVILLE HIGH SCHOOL THEN GERS AND RETURN TO STANGER TAXI RANK ON THE SAME	
12.9	KZNNRCBC601NS112394 - STANGER TO GLEDOW MILL FROM STANGER TAXI RANK TURN LEFT TO BALCOMB STREET TURN RIGHT INTO GLEDOW MILL ROAD CROSS R102 THEN PROCEED ALONG GLEDOW MILL ROAD PASSING GLEDOW SUGAR MILL DROP OFF PAND FICK UP PASSENGERS TO GLEDOW MINI MARKET AND ROP OFF AND PICK UP PASSENGERS PROCEED TO GLEDOW MILL MINI MARKET AND DROP OFF AND PICK UP PASSENGERS AND RETURN TO STANGER TAXI RANK IN THE SAME ROUTE.				
12.10	FROM STANGER			OW MILL ROAD TURN LEFT INTO R102 TURN RIGHT INTO R74 RETURN TO STANGER TAXI RANK ON THE SAMEROUTE.	
12.11	KZNNRCBC601NS112456 - STANGER TO NEWGEELERLAND FROM STANGER TAXI RANK LEFT BALCOMB STREET, TURN RIGHT TO GLEDOW MILL ROAD TURN RIGHT TO R102 TURN RIGHT INTO NEW GEELERLAND AND DROP OFF AND PICK UP PASSENGERS AND RETURN TO STANGER TYAXI RANK ON THE SAME ROUTE.				

transport GAZETTE Department: LGKZNG46-2023-FEB Transport **REGION: ALL** Province of KwaZulu-Natal KZNNRCBC601NS112487 - STANGER TO SHAKAVILLE FROM STANGER TAXI RANK TURN LEFT TO BALCOMB STREET TURN LEFT INTO GLEDOW MILL RAOD TURN RIGHT INTO KING SHAKA, TURN LEFT INTO 12.12 MAHATMA GANDI ROAD TURN RIGHT INTO CATO STREET ALONG SHAKAVILLE, DROP OFF PASSENGER AND PICK UP TURN LEFT TO BAUHUAI RIGHT INTO SHAKAVILLE STREET LEFT TO SCHOOL STREET LEFT TO MDIMA RIGHT TO MAFAVUKE, RIGHT TO NOBAMBA RIGHT TO MFECANE AND DROP OFF AND PICK UP PASSENGERS AND RETURN TO STANGER TAXI RANK ON THE SAME ROUTE. 12.13 KZNNRCBC601NS112518 - STANGER TO LINDELANI ROM STANGER TAXING STANGEN TO EINDEAN BULCOMB STREET LEFT INTO GLEDMILL ROAD, TURN RIGHT INTO KING SHAKA PROCEED INTO DOESBURG ROAD, LEFT INTO LINDELANI ROAD DROP OFF AND PICK UP PASSENGERS AND RETURN TO STANGER TAXI RANK ON THE SAME ROUTE. 12.14 KZNNRCBC601NS112549 - STANGER TO DORINGKOP AZMINGGEOUNI 12349 - STANGER TO DURINGKOF FROM STANGER TAXI RANK RIGHT INTO BALCOMB STREET LEFT INTO GLEDOMILL ROAD, TURN RIGHT INTO KING SHAKA ROAD PROCEED ALONG DOESBURGH ROAD, TURN LEFT TO P10 PASS SHAKAMBULA PASS EMPUMELELO CLINIC LEFT INTO DORINGKOP DROP AND PICK UP PASSENGERS AND RETURN ON TO STANGER TAXI RANK ON THE SAME ROUTE. KZNNRCBC601NS112580 - STANGER TO CHARLOTEDALE FROM STANGER TAXI RANK, TURN RIGHT INTO GLEDOW MILL ROAD, TURN RIGHT INTO R102 PROCEED ALONG R102,, TURN LEFT AND PASS GROUTVILLE CLINIC PASS ALDENVILLE PRIMARY SCHOOL PASS THE CHARLOTEDALE RAILWAY STATION, TURN LEFT TO CHARLOTEDALE INFORMAL SETTELMENT, PICK UP AND DROP PASSENGERS AND RETURN TO STANGER TAXI RANK ON THE SAME ROUTE. 12.15 KZNNRCBC601NS112611 - STANGER TO CRANBROOK FROM STANGER TAXI RANK RIGHT TO BALCOMB STREET LEFT TO CHIEF ALBERT STREET PROCEED PASSING STANGER POLICE STATION, TURN RIGHT TO R102 PASSING CRANBROOK ROAD PROCEED ALONG CRANBOOK ROAD AND PASS ZILUNGISELE PRIOMARY SCHOOL AND MGIGIMBE 12.16 PRIMARY SCHOOL BOTH ON THE LEFT AND AT CRANBROOK PICK AND DROP PASSENGERS AND RETURN TO STANGER TAXI RANK ON THE SAME ROUTE. 12.17 KZNNRCBC601NS112642 - STANGER TO GROUTVILLE REMINDEDGE TABLE FOR THE AND THE OFFECT OF DETAILS AND LEFT TO ALBERT LUTHULI STREET JOIN R102 PROCEED AND TURN RIGHT TO NOKUKHANYA LUTHULI STREET PASS LUTHULI MUSEUM, TURN LEFT AT THE T JUNCTION PASS THE GRAVE YARD AT MELANDA TO DROP OF AND PICK UP PASSENGERS AND RETURN TO STANGER TAXI RANK ON THE SAME ROUTE. KZNNRCBC601NS112673 - STANGER TO ETHEMBENI TWO FROM STANGER TAXI RANK TURN LEFT TO BALCOMB TURN, RIGHT TO GLEDOW MILL ROAD, LEFT TO R102 TURN RIGHT TO JOIN R74 PROCEED STRAIGHT UNTIL YOU JOIN N2 SOUTH FREEWAY PROCEED AND TURN TO THE FIRST LEFT TURN OFF, TURN RIGHT TO D226 AND CROSS OVER N2 FREEWAY, TURN TO THE FIRST RIGHT PALL LAND PASSING B&B TO ETHEMBENI TWO DROP OFF AND PICK UP PASSENGERS AND RETURN TO STANGER TAXI RANK ON THE SAME ROUTE 12.18 KZNNRCBC601NS112704 - STANGER TO TINLEY MANOR 12.19 REINFOLOGIER TAXING FOR THE TINTO BALCOMB STREET TURN LEFT INTO CHIEF ALBERT LUTHULI STREET PROCEED PASSING STANGER POLICE STATION TURN RIGHT TO JOIN R102 TURN LEFT TINLEY MANOR ROAD PASS UNDERNEATH THE BRIDGE PROCEED STRAIGHT TO TINLEY MANOR PICK UP AND DROP OFF AND PICK UP PASSENGERS AND RETURN TO STANGER TAXI RANK ON THE SAME ROUTE. KZNNRCBC601NS112735 - STANGER TO EMPANGENI FROM STANGER TAXI RANK TURN LEFT TO BALCOMB STREET TURN RIGHT TO GLEDOW MILL TURN LEFT TO R102 NORTH, PROCEED STRAIGHT UNTIL TURN LEFT TO R34 TURN RIGHT TO UNNAMED ROAD AFTER MAXWELL TURN RIGHT TO COMMERCIAL ROAD AND TURN RIGHT INTO EMPANGENI B RANK. DROP OF AND PICK UP PASSENGERS AND RETURN TO STANGER TAXI RANK ON THE SAME ROUTE. 12.20 KZNNRCBC601NS112797 - STANGER TO MTUBATUBA FROM STANGER TAXI RANK LEFT ONTO BALCOMB STREET TURN RIGHT INTO GLEDOW MILL ROAD LEFT INTO R102 RIGHT INTO R74 PROCEED TO JOIN N2 NORTH FREEWAY PASS MTHUNZINI TOLL PLAZA, PROCEED UNTIL TURN RIGHT TO JOIN TO JOIN R618 TURN LEFT TO INYATHI ROAD AND 12.21 TURN RIGHT INTO MTUBATUBA TAXI RANK, DROP OFF AND PICK UP RETURN TO STANGER TAXI RANK ON THE SAME ROUTE KZNNRCBC601NS112828 - STANGER TO ASHVILLE / MADUNDUBE FROM STANGER TAXI RANK TURN LEFT INTO BELCOMB STREET TURN LEFT TO GLEDOW MILL TURN RIGHT INTO KING SHAKA STREET TURN LEFT 12.22 TWO RT4 PASS STANGER KEARSENEY, DROP OFF PASSENGERS PASS KWANYONGO SPAZA SHOP AT MADUNDUBE AND DROP OF PASSENGERS TURN LEFT TO GLENDALE ROAD PASSING NYASENI STORE TO EMKHAMBINI STOP AT MADUNDUBE, DROP OFF AND PICK UP AT RETURN TO STANGER TAXI RANK ON THE SAME ROUTE. KZNNRCBC601NS112890 - STANGER TO SANSOSI FROM STANGER TAXI RANK LEFT TO BALCOMB STREET TURN LEFT TO GLEDOW MILL ROAD, TURN RIGHT TO KING SHAKA ROAD PROCEED ALONG 12.23 DOESBURG ROAD TURN LEFT TO SANSOSI PICK UP AND DROP OFF PASSENGERS AND RETURN TO STANGER TAXI RANK ON THE SAME ROUTE. 12.24 KZNNRCBC601NS112921 - STANGER TO DRIEFONTEIN FROM STANGER TAXING RANK, RIGHT BALCOMBE STREET, TURN LEFT TO CHIEF ALBERT LUTHULI STREET PROCEED PASSING STANGER POLICE STATION, TURN RIGHT TO R102 PROCEED ALONG R102, TURN RIGHT ON COMPENSATION ROAD PROCEED TO DRIEFONTEIN TAXI RANK DROP AND PICK UP PASSENGERS AND RETURN TO STANGER TAXI RANK ON THE SAME ROUTE 12.25 KZNNRCBC601NS112952 - STANGER TO SHEFIELD FROM STANGER TAXI RANK TURN LEFT TO BALCOMB STREET TURN RIGHT TO GLEDOW MILL ROAD PROCEED AND TURN RIGHT TO JOIN R102 ALONG R102 TURN LEFT SALT ROCK ROAD AND CROSSOVER N2 FREEWAY INTO SHEFIELD BEACH ROAD PROCEED SHEFIELD BEACH ROAD DROP OFF PASSENGERS PASSING CBD TO BP GARAGE TO SHEFIELD BEACH DROP OFF AND PICK UP PASSENGERS AND RETURN TO STANGER TAXI RANK ON THE SAME ROUTE KZNNRCBC601NS112983 - STANGER TO GREYTOWN 12.26 RFOM STANGER TAXI RANK TURN LEFT INTO BELCOMB STREET TURN LEFT INTO GLEDOW MILL ROUTE, RIGHT INTO KING SHAKA STREET LEFT INTO R74, PROCEED AND TURN LEFT INTO DURBAN STREET INTO GREYTOWN TAXI RANK DROP OFF AND PICK UP PASSENGERS RETURN TO STANGER TAXI RANK ON THE SAME ROUTE. KZNNRCBC601NS113076 - STANGER TO TETE FROM STANGER TAXI RANK TURN INTO BALCOMB STREET TURN LEFT INTO CHIEF ALBERT LUTHULI PROCEED PASSING STANGER POLICE STATION TURN RIGHT R102 PROCEED TUR4 RIGHT TETE TOWNSHIP DROP OFF AND PICK UP PASSENGER AND RETURN TO STANGER TAXI RANK ON THE 12.27 SAME ROUTE KZNNRCBC601NS113138 - STANGER TO SHOMBELA FROM STANGER TAXI RANK TURN INTO BALCOMB STREET TURN LEFT INTO CHIEF ALBERT STREET PASSING STANGER POLICE STATION TURN INTO 12.28 R102 TURN RIGHT TO ZIHLABATHINI PASSING LLOYD SCHOOL TURN LEFT PROCEED TO SHOMBELA TOWNSHIP DROP OFF AND PICK UP PASSENGER AND RETURN TO STANGER TAXI RANK ON THE SAME ROUTE. KZNNRCBC601NS113169 - STANGER TO NKOBONGO 12.29 FROM STANGER TAXI RANK TURN INTO BALCOMB STREET TURN LEFT INTO CHIEF ALBERT STREET PASSING STANGER POLICE STATION TURN INTO R102 TURN RIGHT INTO CEMETERY ROAD PROCEED TO NKOBONGO TOWNSHIP DROP OFF AND PICK UP PASSENGER AND RETURN TO STQANGER TAXI RANK ON THE SAME ROUTE. KZNNRCBC601NS113200 - STANGER TO SHAKASKRAAL (NKOBONGO) FROM STANGER TAXI RANK TURN INTO BALCOMB STREET TURN LEFT INTO CHIEF ALBERT STREET PASSING STANGER POLICE STATION TURN INTO R102 INTO SHAKASKRAAL CBD TURN RIGHT INTO SCHOOL ROAD PROCEED TO NKOBONGO TOWNSHIP DROP OFF AND PICK UP PASSENGER AND RETURN TO STANGER TAXI RANK ON THE SAME ROUTE. 12.30

		transport Department: Transport Province of KwaZulu-Natal	GAZETTE LGKZNG46-2023-FEB REGION: ALL
12.31	FROM STANGER TO JOIN R102 PA		TURN LEFT INTO CHIEF ALBERT STREET PASSING STANGER POLICE STATIONTURN RIGHT TVILLE DROP OFF AND PICK UP PASSENGER AND TURN RIGHT TO D393 AT GROUTVILLE ANGER TAXI RANK ON THE SAME ROUTE.
12.32	FROM STANGER	PROCEED NYATHIKAZI PROCEED TO NYAT	TURN RIGHT GELDOW MILL ROAD, TURN LEFT INTO R102, TURN LEFT TO DARNALL ROAD, HIKAZI DROP OFF AND PICK UP PASSENGER AND RETURN TO STANGER TAXI RANK ON
12.33	FROM STANGER	ROAD PASS BP GARAGE PROCEED HLOMEN	EET TURN RIGHT INTO GLEDOW MILL ROAD, TURN LEFT INTO R102 PROCEED, TURN DLINI TOWNSHIP DROP OF AND PICK UP PASSENGERS AND RETURN TO STANGER TAXI

		transport		GAZETTE
2	ALL SUIT	Department: Transport Province of KwaZulu-Natal		LGKZNG46-2023-FEB REGION: ALL
1)	Application Num	nber: APP0149833	2)	Gazette Number: LGKZNG46-2023-FEB
3)	Applicant: S NC	OBELA	4)	Applicant Address:
	ID NO. 79121254 Association: TH	65087 UTHUKANI TAXI ASSOCIATION (HARDING)		THRTBVC C 4240
5)	Existing Licence ID NO. NOT APP	• Holder: NOT APPLICABLE LICABLE	6)	Existing Licence Holder Address: NOT APPLICABLE
7)	Type of applicat	ion: NEW OPERATING LICENCE	8)	Operating Licence Number: NOTAVAILABLE
9)	Vehicle Type: M		10)	1 X 15 (SEATED) + 0 (STANDING)
11)	Region: UGU-OC			
12.1				
	LIVINGSTONE ST AT N2 TURN TO	FREET UNTIL YOU APPROACH LIVINGSTONE HAWKI	NS STREET INTE	ET, UPON REACHING THE INTERSECTION TURN LEFT INTO ERSECTION, TURN RIGHT INTO HAWKINS STREET LEADING TO N2, FF – LOAD) PROCEED UNTIL YOU REACH MATATIELE TAXI RANK
12.2	2100HE61002P10	150056 - HARDING TO CARLETONVILLE (NW)		
	LIVINGSTONE ST AT N2 JOIN R56,	TREET UNTIL YOU APPROACH LIVINGSTONE /HAWKI	INS STREET INTI "H, WARDEN VILI	JPON REACHING THE INTERSECTION TURN LEFT INTO ERSECTION, TURN RIGHT INTO HAWKINS STREET LEADING TO N2 LERS, VEREENINING (DROP & PASS), JOIN M2 TO CARTONVILLE THE SAME ROUTE.
12.3	2100HE6100G710	0150059 - HARDING TO ORKNEY		
	LIVINGSTONE ST N2, AT N2 JOIN F	TREET UNTIL YOU APPROACH LIVINGSTONE / HAWK R56 PASS UMZIMKULU, IXOPO, RICHMOND, PIETERM IRN TOWARDS BETLEHEM, PASS BETLEHEM, LANDF	(INS STREET INT IARITZBURG (DR	JPON REACHING THE INTERSECTION TURN LEFT INTO ERSECTION, TURN RIGHT INTO HAWKINS STREET LEADING TO JOP AND PASS), JOIN THE N3 PASS HOWICK, MOOI RIVER, D AND STRAIGHT TO THE TAXI RANK IN ORKNEY AND USE THE
12.4	2100HE6100IN10	150055 - HARDING TO RUSTENBURG		
	LIVINGSTONE ST N2 JOIN R56, PA N1 NORTH GOIN	TREET UNTIL YOU APPROACH LIVINGSTONE / HAWK SS UMZIMKULU, IXOPO, RICHMOND, PIETERMARITZ	(INS STREET INT BURG (DROP AN	JPON REACHING THE INTERSECTION TURN LEFT INTO ERSECTION, TURN RIGHT INTO HAWKINS STREET LEADING N2 AT ID PASS), JOIN N3 TO JOHANNESBURG PROCEED UNTIL YOU JOIN EED UNTIL JOINING R511 PROCEED TO N4 TO RUSTENBURG TAXI
12.5	22026D11008Z10	052026 - HARDING TO JOHANNESBURG		
	AND JOIN ALEXA VILLIERS, HEIDE	NDRA ROAD INTO COMMERCIAL STREET IN PIETER LBERG, BOKSBURG, SPRUIT, ALBERTON AND JOINI	RMARITZBURG, J NG M2 TO RISSI	O N2, JOIN R56, PASS UMZIMKHULU, RICHMOND, THORNVILLE, OIN N3 AND PASS HOWICK, MOOI RIVER, HARRISMITH, WARDEN, < STREET AND TURN RIGHT INTO DE VILLIERS IN JOHANNESBURG RG. OFFLOAD, LOAD AND RETURN ALONG THE FORWARD ROUTE
12.6	22026D21004R10	052004 - HARDING TAXI RANK TO DURBAN.		
	UNTIL APPROAC AND TURN TO TH ROAD, TURN RIG (OFFLOAD & LOA	HING LIVINGSTONE / HAWKINS STREET INTERSECT HE RIGHT (EAST) PROCEED AND TURN LEFT INTO 3/ GHT TO OLD MAIN ROAD (TE HUIS), TURN RIGHT TO AD), (SWINTON ROAD), PROCEED TO N2 UNTIL YOU I STREET, WARWICK AVENUE, OLD DUTCH ROAD, CI	ION, TURN RIGH OYNER ROAD, TI MOBENI ROAD J JOIN SMITH STF	S THE INTERSECTION, TURN LEFT INTO LIVINGSTONE STREET IT INTO HAWKINS STREET LEADING TO N2. PROCEED ALONG N2 JRN LEFT INTO PROSPECTON ROAD, TURN RIGHT TO WILCOX OIN HIMALAYAS ROAD (PENDLEBURY ROAD), TO RANK 59A REET, WARWICK AVENUE, OLD DUTCH ROAD, CENTENARY UNTIL IL YOU REACH RANK B. OFFLOAD, LOAD AND RETURN ALONG THE
12.7	22026D22024E10	052009 - HARDING TAXI RANK TO KOKSTAD.		
	STREET UNTIL Y PROCEED ALON	OU APPROACH THE LIVINGSTONE / HAWKINS STRE	ET INTERSECTIO	ACHING THE INTERSECTION, TURN LEFT INTO LIVINGSTONE ON TURN RIGHT INTO HAWKINS STREET LEADING TO N2. VED TAXI RANK IN KOKSTAD TAXI RANK OFFLOAD, LOAD AND
12.8	22026D22026D00	052007 - HARDING TAXI RANK TO IZINGOLWENI.		
	STREET UNTIL Y PROCEED ALON	OU APPROACH THE LIVINGSTONE / HAWKINS STRE	ET INTERSECTION	EACHING THE INTERSECTION YOU TURN LEFT INTO LIVINGSTONE DN; TURN RIGHT INTO HAWKINS STREET LEADING TO N2. O THE RIGHT INTO APPROVED TAXI RANK IN IZINGOLWENI.
12.9	22026D22026D00	052010 - HARDING TAXI RANK TO EGUGWINI.		
	STREET UNTIL A PROCEED ALON	PPROACHING THE LIVINGSTONE / HAWKINS STREE	T INTERSECTION	CHING THE INTERSECTION, TURN LEFT INTO LIVINGSTONE N; TURN RIGHT INTO HAWKINS STREET LEADING TO N2. LEFT TO UMZIMKULU ROAD AND PROCEED INTO APPROVED TE IN REVERSE.
12.10	22026D22026D00	0052011 - HARDING TO KWA-JALI		
	STREET UNTIL A PROCEED ALON IN KWA-JALI (D86	PPROACHING THE LIVINGSTONE / HAWKINS STREE G N2 AND TURN LEFT (WEST), PROCEED UNTIL TUR 52). OFFLOAD, LOAD AND RETURN ALONG THE FOR	T INTERSECTION	CHING THE INTERSECTION, TURN LEFT INTO LIVINGSTONE N; AND TURN RIGHT INTO HAWKINS STREET LEADING TO N2. FT (WEZA ROAD), PROCEED AGAIN INTO APPROVED TAXI RANK I REVERSE.
12.11	FROM APPROVE STREET UNTIL A	PPROACHING THE LIVINGSTONE / HAWKINS STREE TURN LEFT (WEST) PROCEEDS INTO APPROVED TA	T INTERSECTIO	CHING THE INTERSECTION, YOU TURN LEFT INTO LIVINGSTONE N; TURN RIGHT INTO HAWKINS STREET LEADING TO N2. PROCEED VEZI (WEZA ROAD). OFFLOAD, LOAD AND RETURN ALONG THE

24		transport	GAZETTE				
1		Department: Transport	LGKZNG46-2023-FEB				
	Statione Stati	Province of KwaZulu-Natal	REGION: ALL				
12.12	22026D22026D0	0052013 - HARDING TAXI RANK TO WEZA SAWMILL.					
	STREET UNTIL	YOU APPROACH THE LIVINGSTONE / HAWKINS STRE NG N2 AND TURN LEFT (WEZA ROAD) INTO APPROVE	EET UPON REACHING THE INTERSECTION, TURN LEFT INTO LIVINGSTONE ET INTERSECTION; TURN RIGHT INTO HAWKINS STREET LEADING TO N2. D TAXI RANK IN SAWMILL. OFFLOAD, LOAD AND RETURN ALONG THE FORWARD				
12.13	22026D22026D0	0052014 - HARDING TAXI RANK TO KWA MBOTHO.					
	STREET UNTIL	APPROACHING THE LIVINGSTONE / HAWKINS STREE TURN RIGHT (EAST), PROCEED INTO APPROVED TAX	EET UPON REACHING THE INTERSECTION TURN LEFT INTO LIVINGSTONE T INTERSECTION, TURN RIGHT INTO HAWKINS STREET LEADING TO N2. PROCEEL KI RANK IN KWAMBOTHO. OFFLOAD, LOAD AND RETURN ALONG THE FORWARD				
12.14	22026D22026D0	0052015 - HARDING TO SANTOMBE					
	STREET UNTIL	APPROACHING LIVINGSTONE / HAWKINS STREET INT TURN RIGHT (EAST), PROCEED INTO APPROVED TAX	EET UPON REACHING THE INTERSECTION, TURN LEFT INTO LIVINGSTONE TERSECTION, TURN RIGHT INTO HAWKINS STREET LEADING TO N2. PROCEED XI RANK IN SANTOMBE. OFFLOAD, LOAD AND RETURN ALONG THE FORWARD				
12.15	22026D22026D0	0052016 - HARDING TAXI RANK TO NYUSWA.					
	STREET UNTIL PROCEED ALO	YOU APPROACH THE LIVINGSTONE / HAWKINS STRE	EET UPON REACHING THE INTERSECTION, YOU TURN LEFT INTO LIVINGSTONE ET INTERSECTION; TURN RIGHT INTO HAWKINS STREET LEADING TO N2. ROVED TAXI RANK IN NYUSWA. OFFLOAD, LOAD AND RETURN ALONG THE				
12.16	22026D22026D0	0052017 - HARDING TO RIETVLEI					
	STREET UNTIL	APPROACHING THE LIVINGSTONE/HAWKINS STREET	EET UPON REACHING THE INTERSECTION, TURN LEFT INTO LIVINGSTONE INTERSECTION; TURN RIGHT INTO HAWKINS STREET LEADING TO N2. PROCEED MANUBER) AND TURN RIGHT AND PROCEED INTO APPROVED TAXI RANK IN UTE IN REVERSE.				
12.17	22026D22026D0	0052018 - HARDING TO NGUNJINI					
	STREET UNTIL PROCEED ALO	YOU APPROACH THE LIVINGSTONE / HAWKINS STRE	EET UPON REACHING THE INTERSECTION, YOU TURN LEFT INTO LIVINGSTONE ET INTERSECTION; TURN RIGHT INTO HAWKINS STREET LEADING TO N2. RN TO THE RIGHT AT SINGISI ROAD AND PROCEED INTO APPROVED TAXI RANK ROUTE IN REVERSE.				
12.18	22026D22026D0	22026D22026D00052019 - HARDING TO KWA-GQIGQA					
	UNTIL APPROA STREET TURN	CHING THE LIVINGSTONE / HAWKINS STREET INTERS	EET UPON REACHING THE INTERSECTION, LEFT INTO LIVINGSTONE STREET SECTION, TURN RIGHT INTO HAWKINS STREET LEADING TO N2. AT HAWKINS UI TURN TO THE LEFT TO KWA-GQIGQA ROAD P327 AND PROCEED INTO ORWARD ROUTE IN REVERSE.				
12.19	22026D22026D0	0052020 - HARDING TO KWAMACHI					
	LEFT INTO LIVIN ROAD UNTIL YO	IGSTONE STREET UNTIL YOU APPROACH THE LIVING	JPON REACHING THE LIVINGSTONE / FIELD STREET INTERSECTION, YOU TURN SSTONE / HAWKINS STREET YOU TURN TO THE LEFT AND PROCEED WITH BIZAN/ PROCEED INTO APPROVED TAXI RANK. OFFLOAD, LOAD AND RETURN ALONG				
12.20	22026D22026D0	0052021 - HARDING TO UMZIMKHULU.					
	FROM APPROV OFFLOAD, LOAI	ED TAXI RANK IN HARDING PROCEED ALONG HAWKII D AND RETURN ALONG THE FORWARD ROUTE IN REV	NS STREET INTO N2, JOIN R56 TO APPROVED TAXI RANK UMZIMKHULU. VERSE.				
12.21	22026D22026D0	0052022 - HARDING TO BIZANA.					
		PROVED TAXI RANK IN BIZANA IN THE EASTERN CAP	STREET INTO N2, PROCEED UNTIL YOU JOIN GUNDRIFT/BIZANA, AND TURN LEFT PE. OFFLOAD, LOAD AND RETURN ALONG THE FORWARD ROUTE FORWARD				
12.22	THEN TURN LEI		PROCEED ALONG HAWKINS STREET INTO N2, PROCEED TOWARDS KOKSTAD (PHAKADE) PROCEED INTO APPROVED TAXI RANK IN FLAGSTAFF. VERSE.				
_	ALTERNATIVEL HARDING.	Y: TURN AT MAGUSHENI (R61) TOWARDS BIZANA, TU	RN LEFT AND JOIN HARDING ROAD AT THE NOMLACU TURN OFF PROCEED TO				
12.23	AND TURN LEF FLAGSTAFF (DF	T TOWARDS UMTATA AND TURN LEFT INTO R61 (PHA ROP OFF), PROCEED ALONG R61 TO LUSIKISIKI TAXI I	PROCEED ALONG HAWKINS STREET INTO N2, PROCEED AND PASS KOKSTAD KADE) PROCEDD AND TURN RIGHT AT MAGUSHENI AND PROCEED TO RANK. OFFLOAD, LOAD AND RETURN ALONG THE FORWARD ROUTE IN REVERSE RN LEFT AND JOIN HARDING ROAD AT THE NOMLACU TURN OFF AND PROCEED				
12.24		0052029 - FROM THUTHUKANI (HARDING) TAXI RANK SENGERS EN ROUTE.	TO POINTS WITHIN THE PROVINCE OF KZN ONLY. NO PICKING UP OR SETTING				
2.25	22026D22067A1	0052006 - HARDING TO PORT SHEPSTONE					
	UNTIL APPROA ALONG N2, TUF	CHING THE LIVINGSTONE / HAWKINS STREET INTERS	UPON REACHING THE INTERSECTION, TURN LEFT INTO LIVINGSTONE STREET SECTION, AND TURN RIGHT INTO HAWKINS STREET LEADING TO N2. PROCEED ED TAXI RANK IN PORT SHEPSTONE. OFFLOAD, LOAD AND RETURN ALONG THE				

		transport Department: Transport Province of KwaZulu-Natal	GAZETTE LGKZNG46-2023-FEB REGION: ALL
12.26	22026D22068T10	0052008 - HARDING TAXI RANK TO PIETERMARITZBURG	
	APPROACHING LEFT (WEST) PR PIETERMARITZE APPROVED TAX	THE LIVINGSTONE / HAWKINS STREET INTERSECTION A COCEED UNTIL TURNING RIGHT TO R56. PROCEED ALO	CHING THE INTERSECTION, TURN LEFT INTO LIVINGSTONE STREET UNTIL NND TURN RIGHT INTO HAWKINS STREET LEADING TO N2. AT N2, TURN TO THE NG R56 AND PASS UMZIMKULU, IXOPO, RICHMOND, AND AT IN LEFT INTO COMMERCIAL ROAD UNTIL JOINING LONGMARKET STREET INTO ETURN ALONG THE FORWARD ROUTE IN REVERSE.
12.27	22026D7204W61	0052027 - HARDING TO WELKOM	
	AND JOIN ALEXA	ANDRA ROAD INTO COMMERCIAL STREET IN PIETERMA ILEHEM, SENEKAL, WINBURG, JOIN R73 TO VIRGINIA IN	STREET INTO N2, JOIN R56, PASS UMZIMKHULU, RICHMOND, THORNVILLE, RITZBURG, JOIN N3 AND PASS HOWICK, MOOI RIVER, HARRISMITH, JOIN N5 TO WELKOM TAXI RANK. OFFLOAD, LOAD AND RETURN ALONG THE FORWARD

5		transport		GAZETTE	
Z		Transport Province of KwaZulu-Natal		LGKZNG46-2023-FEB REGION: ALL	
1)	Application Nur	nber: APP0149834	2)	Gazette Number: LGKZNG46-2023-FEB	
3)	Applicant: S NO ID NO. 7912125	COBELA	4)	Applicant Address: P.O BOX1106 HARDING 4680	
5)	Existing Licenc ID NO. NOT APP	e Holder: NOT APPLICABLE PLICABLE	6)	Existing Licence Holder Address: NOT APPLICABLE	
7)	Type of applica	tion: NEW OPERATING LICENCE	8)	Operating Licence Number: NOTAVAILABLE	
9)	Vehicle Type: N	IINIBUS	10)	1 X 15 (SEATED) + 0 (STANDING)	
11)	Region: UGU-O	GWINI			
12.1	2100HE32019O1	0150038 - HARDING TO MATATIELE			
	LIVINGSTONE S AT N2 TURN TO	TREET UNTIL YOU APPROACH LIVINGSTONE HAWKIN	IS STREET INT	ET, UPON REACHING THE INTERSECTION TURN LEFT INTO ERSECTION, TURN RIGHT INTO HAWKINS STREET LEADING TO N2, FF – LOAD) PROCEED UNTIL YOU REACH MATATIELE TAXI RANK	
12.2	2100HE61002P1	0150056 - HARDING TO CARLETONVILLE (NW)			
	LIVINGSTONE S AT N2 JOIN R56 TAXI RANK (DR)	TREET UNTIL YOU APPROACH LIVINGSTONE /HAWKII , PASS UMZIMKULU, IXOPO, MOOI RIVER, HARRISMIT) P & PASS) JOIN M2 TO CARLETON TAXI RANK AND O	NS STREET INT H, WARDEN VII	UPON REACHING THE INTERSECTION TURN LEFT INTO ERSECTION, TURN RIGHT INTO HAWKINS STREET LEADING TO N2 LERS, VEREENINING (DROP & PASS), JOIN M2 TO CARTONVILLE E THE SAME ROUTE.	
12.3	2100HE6100G71	0150059 - HARDING TO ORKNEY			
	FROM APPROVED TAXI RANK IN HARDING EXIT AND TURN LEFT TO FIELD STREET, UPON REACHING THE INTERSECTION TURN LEFT INTO LIVINGSTONE STREET UNTIL YOU APPROACH LIVINGSTONE / HAWKINS STREET INTERSECTION, TURN RIGHT INTO HAWKINS STREET LEADING TO N2, AT N2 JOIN R56 PASS UMZIMKULU, IXOPO, RICHMOND, PIETERMARITZBURG (DROP AND PASS), JOIN THE N3 PASS HOWICK, MOOI RIVER, HARRISMITH, TURN TOWARDS BETLEHEM, PASS BETLEHEM, LANDRY& KROONSTAD AND STRAIGHT TO THE TAXI RANK IN ORKNEY AND USE THE SAME ROUTE ON RETURN.				
12.4	2100HE6100IN1	0150055 - HARDING TO RUSTENBURG			
	LIVINGSTONE S N2 JOIN R56, PA N1 NORTH GOIN	STREET UNTIL YOU APPROACH LIVINGSTONE / HAWKI ASS UMZIMKULU, IXOPO, RICHMOND, PIETERMARITZE	INS STREET IN BURG (DROP A	UPON REACHING THE INTERSECTION TURN LEFT INTO TERSECTION, TURN RIGHT INTO HAWKINS STREET LEADING N2 AT ND PASS), JOIN N3 TO JOHANNESBURG PROCEED UNTIL YOU JOIN SEED UNTIL JOINING R511 PROCEED TO N4 TO RUSTENBURG TAXI	
12.5	22026D11008Z1	0052026 - HARDING TO JOHANNESBURG			
	AND JOIN ALEX VILLIERS, HEIDI	ANDRA ROAD INTO COMMERCIAL STREET IN PIETER! ELBERG, BOKSBURG, SPRUIT, ALBERTON AND JOININ	MARITZBURG, IG M2 TO RISS	TO N2, JOIN R56, PASS UMZIMKHULU, RICHMOND, THORNVILLE, JOIN N3 AND PASS HOWICK, MOOI RIVER, HARRISMITH, WARDEN, IK STREET AND TURN RIGHT INTO DE VILLIERS IN JOHANNESBURG JRG. OFFLOAD, LOAD AND RETURN ALONG THE FORWARD ROUTE	
12.6	22026D21004R1	0052004 - HARDING TAXI RANK TO DURBAN.			
	UNTIL APPROA AND TURN TO T ROAD, TURN RI (OFFLOAD & LO YOU JOIN SMIT	CHING LIVINGSTONE / HAWKINS STREET INTERSECTI HE RIGHT (EAST) PROCEED AND TURN LEFT INTO JO GHT TO OLD MAIN ROAD (TE HUIS), TURN RIGHT TO N AD), (SWINTON ROAD), PROCEED TO N2 UNTL YOU	on, turn rig Dyner Road, 1 Mobeni Road Join Smith St	G THE INTERSECTION, TURN LEFT INTO LIVINGSTONE STREET HT INTO HAWKINS STREET LEADING TO N2. PROCEED ALONG N2 'URN LEFT INTO PROSPECTON ROAD, TURN RIGHT TO WILCOX JOIN HIMALAYAS ROAD (PENDLEBURY ROAD), TO RANK 59A REET, WARWICK AVENUE, OLD DUTCH ROAD, CENTENARY UNTIL IIL YOU REACH RANK B. OFFLOAD, LOAD AND RETURN ALONG THE	
12.7	22026D22024E1	0052009 - HARDING TAXI RANK TO KOKSTAD.			
	STREET UNTIL	YOU APPROACH THE LIVINGSTONE / HAWKINS STREE	ET INTERSECT	EACHING THE INTERSECTION, TURN LEFT INTO LIVINGSTONE ON TURN RIGHT INTO HAWKINS STREET LEADING TO N2. OVED TAXI RANK IN KOKSTAD TAXI RANK OFFLOAD, LOAD AND	
12.8	22026D22026D0	0052007 - HARDING TAXI RANK TO IZINGOLWENI.			
	STREET UNTIL	YOU APPROACH THE LIVINGSTONE / HAWKINS STREE	ET INTERSECT	EACHING THE INTERSECTION YOU TURN LEFT INTO LIVINGSTONE ON; TURN RIGHT INTO HAWKINS STREET LEADING TO N2. TO THE RIGHT INTO APPROVED TAXI RANK IN IZINGOLWENI.	
12.9	22026D22026D0	0052010 - HARDING TAXI RANK TO EGUGWINI.			
	STREET UNTIL	APPROACHING THE LIVINGSTONE / HAWKINS STREET	INTERSECTION U TURN TO TH	CHING THE INTERSECTION, TURN LEFT INTO LIVINGSTONE NI, TURN RIGHT INTO HAWKINS STREET LEADING TO N2. E LEFT TO UMZIMKULU ROAD AND PROCEED INTO APPROVED ITE IN REVERSE.	
12.10	22026D22026D0	0052011 - HARDING TO KWA-JALI			
	STREET UNTIL	APPROACHING THE LIVINGSTONE / HAWKINS STREET	INTERSECTION	CHING THE INTERSECTION, TURN LEFT INTO LIVINGSTONE IN; AND TURN RIGHT INTO HAWKINS STREET LEADING TO N2. EFT (WEZA ROAD), PROCEED AGAIN INTO APPROVED TAXI RANK N REVERSE.	

1		4		~ · =====
M		transport		GAZETTE
A		Department: Transport		LGKZNG46-2023-FEB
	State - State	Province of KwaZulu-N	latal	REGION: ALL
12.11	FROM APPROVE STREET UNTIL A ALONG N2 AND	APPROACHING THE LIVINGSTONE	LEFT TO FIELD STREET UPON REACHING THE INTE / HAWKINS STREET INTERSECTION; TURN RIGHT NTO APPROVED TAXI RANK IN IKHWEZI (WEZA RO/	INTO HAWKINS STREET LEADING TO N2. PROCEED
12.12	22026D22026D0	0052013 - HARDING TAXI RANK TC	D WEZA SAWMILL.	
	STREET UNTIL Y	YOU APPROACH THE LIVINGSTON	LEFT TO FIELD STREET UPON REACHING THE INTE IE / HAWKINS STREET INTERSECTION; TURN RIGHT AD) INTO APPROVED TAXI RANK IN SAWMILL. OFFL	T INTO HAWKINS STREET LEADING TO N2.
12.13	22026D22026D0	0052014 - HARDING TAXI RANK TC	D KWA MBOTHO.	
	STREET UNTIL A	APPROACHING THE LIVINGSTONE TURN RIGHT (EAST), PROCEED IN	LEFT TO FIELD STREET UPON REACHING THE INTE / HAWKINS STREET INTERSECTION, TURN RIGHT NTO APPROVED TAXI RANK IN KWAMBOTHO. OFFL	INTO HAWKINS STREET LEADING TO N2. PROCEED
12.14	22026D22026D0	0052015 - HARDING TO SANTOMB	E	
	STREET UNTIL A	APPROACHING LIVINGSTONE / HA TURN RIGHT (EAST), PROCEED IN	LEFT TO FIELD STREET UPON REACHING THE INTE WKINS STREET INTERSECTION, TURN RIGHT INTO NTO APPROVED TAXI RANK IN SANTOMBE. OFFLOA	HAWKINS STREET LEADING TO N2. PROCEED
12.15	22026D22026D0	0052016 - HARDING TAXI RANK TO	DNYUSWA.	
	STREET UNTIL Y PROCEED ALON	YOU APPROACH THE LIVINGSTON	LEFT TO FIELD STREET UPON REACHING THE INTE IE / HAWKINS STREET INTERSECTION; TURN RIGHT ROCEED INTO APPROVED TAXI RANK IN NYUSWA.	T INTO HAWKINS STREET LEADING TO N2.
12.16	22026D22026D0	0052017 - HARDING TO RIETVLEI		
	STREET UNTIL A ALONG N2 AND	APPROACHING THE LIVINGSTONE TURN LEFT (WEZA) PROCEED UN	LEFT TO FIELD STREET UPON REACHING THE INTE /HAWKINS STREET INTERSECTION; TURN RIGHT IN TIL YOU JOIN R56 (MANUBER) AND TURN RIGHT AN THE FORWARD ROUTE IN REVERSE.	NTO HAWKINS STREET LEADING TO N2. PROCEED
12.17	22026D22026D0	0052018 - HARDING TO NGUNJINI		
	STREET UNTIL Y PROCEED ALON	YOU APPROACH THE LIVINGSTON	LEFT TO FIELD STREET UPON REACHING THE INIT IE / HAWKINS STREET INTERSECTION; TURN RIGHT SED UNTIL YOU TURN TO THE RIGHT AT SINGISI R ING THE FORWARD ROUTE IN REVERSE.	T INTO HAWKINS STREET LEADING TO N2.
12.18	22026D22026D0	0052019 - HARDING TO KWA-GQIG	GQA	
	UNTIL APPROAD	CHING THE LIVINGSTONE / HAWKI LEFT AND PROCEED ALONG BIZA	LEFT TO FIELD STREET UPON REACHING THE INT INS STREET INTERSECTION, TURN RIGHT INTO HAI NA ROAD UNTIL YOU TURN TO THE LEFT TO KWA- TURN ALONG THE FORWARD ROUTE IN REVERSE.	WKINS STREET LEADING TO N2. AT HAWKINS
12.19		0052020 - HARDING TO KWAMACH		
	LEFT INTO LIVIN ROAD UNTIL YO	IGSTONE STREET UNTIL YOU APP	TO FIELD STREET UPON REACHING THE LIVINGST PROACH THE LIVINGSTONE / HAWKINS STREET YO .CHI ROAD P58 AND PROCEED INTO APPROVED TA	U TURN TO THE LEFT AND PROCEED WITH BIZANA
12.20	22026D22026D0	0052021 - HARDING TO UMZIMKHU	JLU.	
		ED TAXI RANK IN HARDING PROCE O AND RETURN ALONG THE FORW	EED ALONG HAWKINS STREET INTO N2, JOIN R56 T VARD ROUTE IN REVERSE.	TO APPROVED TAXI RANK UMZIMKHULU.
12.21	22026D22026D0	0052022 - HARDING TO BIZANA.		
	INTO R56 TO AP ROUTE IN REVE	PROVED TAXI RANK IN BIZANA IN RSE.	D ALONG HAWKINS STREET INTO N2, PROCEED UN I THE EASTERN CAPE. OFFLOAD, LOAD AND RETUF	RN ALONG THE FORWARD ROUTE FORWARD
12.22	THEN TURN LEF		RANK IN HARDING PROCEED ALONG HAWKINS STF URN LEFT INTO R61 (PHAKADE) PROCEED INTO AP VARD ROUTE IN REVERSE.	
	ALTERNATIVELY HARDING.	Y: TURN AT MAGUSHENI (R61) TO	WARDS BIZANA, TURN LEFT AND JOIN HARDING RO	OAD AT THE NOMLACU TURN OFF PROCEED TO
12.23	AND TURN LEFT FLAGSTAFF (DR	TOWARDS UMTATA AND TURN L ROP OFF), PROCEED ALONG R61 T	RANK IN HARDING PROCEED ALONG HAWKINS ST EFT INTO R61 (PHAKADE) PROCEDD AND TURN RI TO LUSIKISIKI TAXI RANK. OFFLOAD, LOAD AND RE VARDS BIZANA, TURN LEFT AND JOIN HARDING RC	GHT AT MAGUSHENI AND PROCEED TO TURN ALONG THE FORWARD ROUTE IN REVERSE.
12.24		0052029 - FROM THUTHUKANI (HA SENGERS EN ROUTE.	ARDING) TAXI RANK TO POINTS WITHIN THE PROVIN	NCE OF KZN ONLY. NO PICKING UP OR SETTING
12.25		0052006 - HARDING TO PORT SHE	PSTONE	
	UNTIL APPROAD ALONG N2, TUR	CHING THE LIVINGSTONE / HAWKI	TO FIELD STREET UPON REACHING THE INTERSE INS STREET INTERSECTION, AND TURN RIGHT INTO DEED TO APPROVED TAXI RANK IN PORT SHEPST	O HAWKINS STREET LEADING TO N2. PROCEED

		transport Department: Transport Province of KwaZulu-Natal	GAZETTE LGKZNG46-2023-FEB REGION: ALL
12.26	FROM HARDING APPROACHING LEFT (WEST) PR PIETERMARITZE APPROVED TAX	THE LIVINGSTONE / HAWKINS STREET INTERSEC ROCEED UNTIL TURNING RIGHT TO R56. PROCEEL BURG EITHER TURN LEFT INTO COLLEGE ROAD O	BURG. REACHING THE INTERSECTION, TURN LEFT INTO LIVINGSTONE STREET UNTIL ION AND TURN RIGHT INTO HAWKINS STREET LEADING TO N2. AT N2, TURN TO THE ALONG R56 AND PASS UMZIMKULU, IXOPO, RICHMOND, AND AT R TURN LEFT INTO COMMERCIAL ROAD UNTIL JOINING LONGMARKET STREET INTO IND RETURN ALONG THE FORWARD ROUTE IN REVERSE.
12.27	FROM APPROVE	ANDRA ROAD INTO COMMERCIAL STREET IN PIET ILEHEM, SENEKAL, WINBURG, JOIN R73 TO VIRGII	KINS STREET INTO N2, JOIN R56, PASS UMZIMKHULU, RICHMOND, THORNVILLE, ERMARITZBURG, JOIN N3 AND PASS HOWICK, MOOI RIVER, HARRISMITH, JOIN N5 IA INTO WELKOM TAXI RANK. OFFLOAD, LOAD AND RETURN ALONG THE FORWARD

		transport Department: Transport		GAZETTE LGKZNG46-2023-FEB	
~		Province of KwaZulu-Natal		REGION: ALL	
1)	Application Num	ber: APP0149881	2)	Gazette Number: LGKZNG46-2023-FEB	
3)	Applicant: SS NG ID NO. 670728528 Association: STA		4)	Applicant Address: P.O BOX 4555 STANGER	
5)	Existing Licence ID NO. NOT APPL	Holder: NOT APPLICABLE ICABLE	6)	4450 Existing Licence Holder Address: NOT APPLICABLE	
7)	Type of application	on: NEW OPERATING LICENCE	8)	Operating Licence Number: NOTAVAILABLE	
9)	Vehicle Type: Mil	NIBUS	10)	1 X 15 (SEATED) + 0 (STANDING)	
11) 12.1	Region: ILEMBE				
12.1	FROM STANGER GLEDOWMILL RC PASS MTUNZINI, PROCEED AND T	AD, TURN LEFT INTO R102 PASSING MANDINI ,GINGINDL PASS EMPANGENI USING R102 JOIN N2 TO MTUBATUBA F	OVU ANE PASS HLU DROP O	REET, TURN LEFT INTO BALCOMB STREET, TURN RIGHT INTO I TURN LEFT INTO R66, TURN RIGHT INTO R102 TO MTHUNZINI, JHLUWE, PASS MKHUZE, TURN RIGHT INTO P522/1 PASS JOZINI FF PASSENGERS PROCEED AND JOIN R22, PROCEED UNTIL ASSENGERS AND BACK TO STANGER TAXI RANK)	
12.2	2 22027Q2202HJ00191826 - STANGER TO BALLITO BAY. FROM STANGER TAXI RANK AT THE CORNER OF CATO AND BALCOMB STREET, TURN LEFT INTO BALCOMB STREET, TURN RIGHT INTO GLEDOWMIL ROAD, TURN RIGHT INTO RIOZ PASS NTSHAWINI, MELLVILLE, GROUTVILLE START PICKING UP AND DROPPING OFF AT ETETE PROCEED TO SHAKASKRAAL RAILWAY STATION (PICK AND DROP) PROCEED AND TURN LEFT INTO SALT ROCK ROAD CROSS N2 FREEWAY PROCEED PASS SIZANI SCHOOL, PASS SHELL GARAGE, PASS SALT ROCK HOTEL, JOIN DOLPHIN CRESCENT ROAD, JOIN OCEAN DRIVE, JOIN DOLPHIN CRESCENT PROCEED AND TURN RIGHT INTO COMPENSATION BEACH BOULEVARD ROAD PROCEED AND TURN INTO TAXI STOP NEXT TO SPAR (DROP OFF ANL PICK UP PASSENGERS), RETURN USING COMPENSATION BEACH BOULEVARD ROAD PROCEED AND TURN INTO TAXI STOP NEXT TO SPAR (DROP OFF ANL PICK UP PASSENGERS), RETURN USING COMPENSATION BEACH BOULEVARD ROAD TROCEED AND TURN INTO TAXI STOP NEXT O SPAR (DROP OFF ANL PICK UP PASSENGERS), RETURN USING COMPENSATION BEACH BOULEVARD ROAD, TURN LEFT TO JOIN HAWKINS ROAD, LEFT INTO BALLITO DRIVE PASS CALTEX GARAGE PROCEED TO A TRAFFIC CIRCLE AND TURN LEFT INTO BALLITO BUSINESS PARK (DROP OFF AND PICK UP PASSENGERS), RETURN TO STANGER TAXI RANK USING BALLITO DRIVE TURN LEFT TO JOIN N2 PROCEED TURN LEFT TO JOIN SALT ROCK ROAD, TURN RIGHT TO JOIN R102 PASS UMHLALI POLICE STATION, PASS STANGER POLICE STATION JOIN ALBERT LUTHULI STREET , TURN RIGHT INTO BALCOMB STREET AND TURN LEFT INTO STANGER TAXI RANK (DROP OFF AND PICK UP PASSENGERS).				
12.3	FROM STANGER STREET, TURN R AND PROCEED W LEFT TO BHAMBA	IGHT INTO MAHTMA GHANDI STREET WHICH BECOMES A /ITH R74 PROCEED AND TURN LEFT INTO R33 PROCEED F	LBERT LI PASSING BECOMIN	ET, TURN RIGHT INTO BALCOMB STREET, TURN LEFT INTO CATO JTHULI STREET, JOIN R74, PASS MAPHUMULO, PASS KRANSKOP SEVEN OAK, PASS NEW HANOVER PROCEED WITH R33 AND TURN IG CHURCH STREET TURN LEFT TO PIETERMARITZBURG TAXI SAME ROUTE).	
12.4	FROM STANGER GLEDOWMILL RC	AD, TURN LEFT INTO R102 TURN LEFT INTO D159 CROSS	RAILWA	REET, TURN LEFT INTO BALCOMB STREET, TURN RIGHT INTO Y BRIDGE (PICK AND DROP PASSENGERS) PROCEED AND TURN PASSENGERS AT THE CORNER OF NALLAH AND SAMARDEE ROAD	
12.5		191818 - STANGER TO MANDENI.			
	ROAD, TURN LEF PROCEED AND T	T TO JOIN R102 PROCEED PASSING NEWGEUDELAND, DA	ARNAL, Z	RN LEFT INTO BALCOMB STREET, TURN RIGHT INTO GLEDOWMILL INKWAZI, FORT PEARSON TUGELA, TURN LEFT TO JOIN D258 ROBOTS, PROCEED AND TURN LEFT INTO MANDENI TAXI RANK, NG THE SAME ROUTE.	
12.6	22027Q220HJ001	97122 - STANGER TO BALLITO BAY.			
	FROM STANGER TAXI RANK AT THE CORNER OF CATO AND BALCOMB STREET, TURN LEFT INTO BALCOMB STREET, TURN RIGHT INTO GLEDOWMILL ROAD, TURN RIGHT INTO R102 PASS NTSHAWINI, MELLVILLE, GROUTVILLE START PICKING UP AND DROPPING OFF AT ETETE PROCEED TO SHAKASKRAAL RAILWAY STATION (PICK AND DROP) PROCEED AND TURN LEFT INTO SALT ROCK ROAD CROSS N2 FREEWAY PROCEED PASS SIZANI SCHOOL, PASS SHELL GARAGE, PASS SALT ROCK HOTEL, JOIN DOLPHIN CRESCENT ROAD, JOIN OCEAN DRIVE, JOIN DOLPHIN CRESCENT PROCEED AND TURN RIGHT INTO COMPENSATION BEACH BOULEVARD ROAD PROCEED AND TURN INTO TAXI STOP NEXT TO SPAR (DROP OFF AND PICK UP PASSENGERS), RETURN USING COMPENSATION BEACH BOULEVARD ROAD PROCEED AND TURN INTO TAXI STOP NEXT TO SPAR (DROP OFF AND PICK UP PASSENGERS), RETURN USING COMPENSATION BEACH BOULEVARD ROAD PROCEED AND TURN INTO TAXI STOP NEXT TO SPAR (DROP OFF AND PICK UP PASSENGERS), RETURN USING COMPENSATION BEACH BOULEVARD ROAD TURN LEFT TO JOIN HAWKINS ROAD, LEFT INTO BALLITO D SINCEGERS) RETURN TO STANGER TAXI RANK USING BALLITO DRIVE TURN LEFT TO JOIN N2 PROCEED TURN LEFT TO JOIN SALT ROCK ROAD, TURN RIGHT TO JOIN R102 PASS UMHLALI POLICE STATION, PASS STANGER POLICE STATION JOIN ALBERT LUTHULI STREET, TURN RIGHT INTO BALCOMB STREET AND TURN LEFT INTO STANGER TAXI RANK (DROP OFF AND PICK UP PASSENGERS).				
12.7	KZNNRCBC601NS112332 - STANGER TO NTSHAWINI FROM STANGER TAXI RANK TURN RIGHT TO BALCOMB STREET TURN LEFT INTO CHIEF ALBERT STREET PROCEED STANGER PASSING POLICE STATION JOIN R102 TURN RIGHT AT GLEDOW CROSSING AND TURN RIGHT INTO NTSHAWINI AREA THEN LEFT AT MAGANGA COTTAGE TO DROP AND PICK PASSENGERS AND RETURN TO STANGER TAXI RANK ON THE SAME.				
12.8	KZNNRCBC601NS112363 - STANGER TO THEMBENI ONE FROM STANGER TAXI RANK TURN LEFT TO BALCOMB STREET TURN RIGHT TO R102, TURN LEFT BEFORE PASSING GROUTVILLE HIGH SCHOOL THEN INTO D226 AT THEMBENI ONE (MJOSTY STOP) TO DROP OFF AND PICK UP PASSENGERS AND RETURN TO STANGER TAXI RANK ON THE SAME ROUTE.				
12.9	KZNNRCBC601NS112394 - STANGER TO GLEDOW MILL FROM STANGER TAXI RANK TURN LEFT TO BALCOMB STREET TURN RIGHT INTO GLEDOW MILL ROAD CROSS R102 THEN PROCEED ALONG GLEDOW MILL ROAD PASSING GLEDOW SUGAR MILL DROP OFF PASSENGERS TO GLEDOW MINI MARKET AND DROP OFF AND PICK UP PASSENGERS PROCEED TO GLEDOW MILL MINI MARKET AND DROP OFF AND PICK UP PASSENGERS AND RETURN TO STANGER TAXI RANK IN THE SAME ROUTE.				
12.10	FROM STANGER			OOW MILL ROAD TURN LEFT INTO R102 TURN RIGHT INTO R74 RETURN TO STANGER TAXI RANK ON THE SAMEROUTE.	
12.11	PROCEED TO BLYTHEDALE BEACH TO DROP OFF AND PICK UP PASSENGERS AND RETURN TO STANGER TAXI RANK ON THE SAMEROUTE. KZNNRCBC601NS112456 - STANGER TO NEWGEELERLAND FROM STANGER TAXI RANK LEFT BALCOMB STREET, TURN RIGHT TO GLEDOW MILL ROAD TURN RIGHT TO R102 TURN RIGHT INTO NEW GEELERLAND AND DROP OFF AND PICK UP PASSENGERS AND RETURN TO STANGER TYAXI RANK ON THE SAME ROUTE.				

ð		transport Department:	GAZETTE LGKZNG46-2023-FEB
Z	Automatical State	Transport Province of KwaZulu-Natal	REGION: ALL
12.12	FROM STANGE MAHATMA GAN INTO SHAKAVIL	DI ROAD TURN RIGHT INTO CATO STREET ALONG SH/	LEFT INTO GLEDOW MILL RAOD TURN RIGHT INTO KING SHAKA, TURN LEFT INTO XKAVILLE, DROP OFF PASSENGER AND PICK UP TURN LEFT TO BAUHINIA RIGHT A RIGHT TO MAFAVUKE, RIGHT TO NOBAMBA RIGHT TO MFECANE AND DROP VK ON THE SAME ROUTE.
12.13	FROM STANGE		O GLEDMILL ROAD, TURN RIGHT INTO KING SHAKA PROCEED INTO DOESBURG GERS AND RETURN TO STANGER TAXI RANK ON THE SAME ROUTE.
12.14	FROM STANGE DOESBURGH R	NS112549 - STANGER TO DORINGKOP R TAXI RANK RIGHT INTO BALCOMB STREET LEFT INT OAD, TURN LEFT TO P10 PASS SHAKAMBULA PASS EN IN TO STANGER TAXI RANK ON THE SAME ROUTE.	O GLEDOMILL ROAD, TURN RIGHT INTO KING SHAKA ROAD PROCEED ALONG IPUMELELO CLINIC LEFT INTO DORINGKOP DROP AND PICK UP PASSENGERS
12.15	FROM STANGE GROUTVILLE C		TURN RIGHT INTO R102 PROCEED ALONG R102,, TURN LEFT AND PASS CHARLOTEDALE RAILWAY STATION, TURN LEFT TO CHARLOTEDALE INFORMAL ANGER TAXI RANK ON THE SAME ROUTE.
12.16	FROM STANGE RIGHT TO R102	PASSING CRANBROOK ROAD PROCEED ALONG CRAI	HEF ALBERT STREET PROCEED PASSING STANGER POLICE STATION, TURN UBOOK ROAD AND PASS ZILUNGISELE PRIOMARY SCHOOL AND MGIGIMBE D DROP PASSENGERS AND RETURN TO STANGER TAXI RANK ON THE SAME
12.17	FROM STANGE NOKUKHANYA		LEFT TO ALBERT LUTHULI STREET JOIN R102 PROCEED AND TURN RIGHT TO AT THE T JUNCTION PASS THE GRAVE YARD AT MELANDA TO DROP OF AND E SAME ROUTE.
12.18	FROM STANGE STRAIGHT UNT FREEWAY, TUR	IL YOU JOIN N2 SOUTH FREEWAY PROCEED AND TUR	O GLEDOW MILL ROAD, LEFT TO R102 TURN RIGHT TO JOIN R74 PROCEED N TO THE FIRST LEFT TURN OFF, TURN RIGHT TO D226 AND CROSS OVER N2 3 TO ETHEMBENI TWO DROP OFF AND PICK UP PASSENGERS AND RETURN TO
12.19	FROM STANGE STATION TURN		T INTO CHIEF ALBERT LUTHULI STREET PROCEED PASSING STANGER POLICE D PASS UNDERNEATH THE BRIDGE PROCEED STRAIGHT TO TINLEY MANOR D STANGER TAXI RANK ON THE SAME ROUTE.
12.20	FROM STANGE UNTIL TURN LE		RIGHT TO GLEDOW MILL TURN LEFT TO R102 NORTH, PROCEED STRAIGHT AXWELL TURN RIGHT TO COMMERCIAL ROAD AND TURN RIGHT INTO URN TO STANGER TAXI RANK ON THE SAME ROUTE.
12.21	FROM STANGE JOIN N2 NORTH	FREEWAY PASS MTHUNZINI TOLL PLAZA, PROCEED	GHT INTO GLEDOW MILL ROAD LEFT INTO R102 RIGHT INTO R74 PROCEED TO UNTIL TURN RIGHT TO JOIN TO JOIN R618 TURN LEFT TO INYATHI ROAD AND RETURN TO STANGER TAXI RANK ON THE SAME ROUTE.
12.22	FROM STANGE INTO R74 PASS TURN LEFT TO	STANGER KEARSENEY, DROP OFF PASSENGERS PAS	N LEFT TO GLEDOW MILL TURN RIGHT INTO KING SHAKA STREET TURN LEFT SS KWANYONGO SPAZA SHOP AT MADUNDUBE AND DROP OF PASSENGERS AMBINI STOP AT MADUNDUBE, DROP OFF AND PICK UP AT RETURN TO
12.23	FROM STANGE		TO GLEDOW MILL ROAD, TURN RIGHT TO KING SHAKA ROAD PROCEED ALONG PASSENGERS AND RETURN TO STANGER TAXI RANK ON THE SAME ROUTE.
12.24	FROM STANGE STATION, TURN	NS112921 - STANGER TO DRIEFONTEIN R TAXI RANK, RIGHT BALCOMBE STREET, TURN LEFT I RIGHT TO R102 PROCEED ALONG R102, TURN RIGHT NGERS AND RETURN TO STANGER TAXI RANK ON TH	TO CHIEF ALBERT LUTHULI STREET PROCEED PASSING STANGER POLICE ON COMPENSATION ROAD PROCEED TO DRIEFONTEIN TAXI RANK DROP AND E SAME ROUTE.
12.25	FROM STANGE ALONG R102 TU	JRN LEFT SALT ROCK ROAD AND CROSSOVER N2 FRE ERS PASSING CBD TO BP GARAGE TO SHEFIELD BEAC	RIGHT TO GLEDOW MILL ROAD PROCEED AND TURN RIGHT TO JOIN R102 EWAY INTO SHEFIELD BEACH ROAD PROCEED SHEFIELD BEACH ROAD DROP H DROP OFF AND PICK UP PASSENGERS AND RETURN TO STANGER TAXI RANK
12.26	FROM STANGE R74, PROCEED		N LEFT INTO GLEDOW MILL ROUTE, RIGHT INTO KING SHAKA STREET LEFT INTO OWN TAXI RANK DROP OFF AND PICK UP PASSENGERS RETURN TO STANGER
12.27	FROM STANGE		T INTO CHIEF ALBERT LUTHULI PROCEED PASSING STANGER POLICE STATION F AND PICK UP PASSENGER AND RETURN TO STANGER TAXI RANK ON THE
12.28	FROM STANGE R102 TURN RIG		T INTO CHIEF ALBERT STREET PASSING STANGER POLICE STATION TURN INTO LEFT PROCEED TO SHOMBELA TOWNSHIP DROP OFF AND PICK UP PASSENGER
2.29	KZNNRCBC6011 FROM STANGE R102 TURN RIG	NS113169 - STANGER TO NKOBONGO R TAXI RANK TURN INTO BALCOMB STREET TURN LEF	T INTO CHIEF ALBERT STREET PASSING STANGER POLICE STATION TURN INTO TOWNSHIP DROP OFF AND PICK UP PASSENGER AND RETURN TO STQANGER
12.30	KZNNRCBC6011 FROM STANGE R102 INTO SHA	NS113200 - STANGER TO SHAKASKRAAL (NKOBONGO) R TAXI RANK TURN INTO BALCOMB STREET TURN LEF	T INTO CHIEF ALBERT STREET PASSING STANGER POLICE STATION TURN INTO DCEED TO NKOBONGO TOWNSHIP DROP OFF AND PICK UP PASSENGER AND

		transport Department: Transport Province of KwaZulu-Natal	GAZETTE LGKZNG46-2023-FEB REGION: ALL
12.31	FROM STANGER TO JOIN R102 P/	ASSING NONHLEVU HIGH SCHOOL AT GF	ET TURN LEFT INTO CHIEF ALBERT STREET PASSING STANGER POLICE STATIONTURN RIGHT IOUTVILLE DROP OFF AND PICK UP PASSENGER AND TURN RIGHT TO D393 AT GROUTVILLE STANGER TAXI RANK ON THE SAME ROUTE.
12.32	2 KZNNRCBC601NS113417 - STANGER TO NYATHIKAZI FROM STANGER TAXI RANK TURN INTO BALCOMB STREET TURN RIGHT GELDOW MILL ROAD, TURN LEFT INTO R102, TURN LEFT TO DARNALL ROAD TURN LEFT AND PROCEED NYATHIKAZI PROCEED TO NYATHIKAZI DROP OFF AND PICK UP PASSENGER AND RETURN TO STANGER TAXI RANK ON THE SAME ROUTE		
12.33	FROM STANGER	ROAD PASS BP GARAGE PROCEED HLO	STREET TURN RIGHT INTO GLEDOW MILL ROAD, TURN LEFT INTO R102 PROCEED, TURN IENDLINI TOWNSHIP DROP OF AND PICK UP PASSENGERS AND RETURN TO STANGER TAXI

		transport Department: Transport Province of KwaZulu-Natal		GAZETTE LGKZNG46-2023-FEB REGION: ALL
1)	Application Nun	nber: APP0149890	2)	Gazette Number: LGKZNG46-2023-FEB
3)	Applicant: A PE ID NO. 45031050 Association: DC		4)	Applicant Address: P.O BOX 495 SHAKASKRAAL 4430
5)	Existing Licence ID NO. NOT APF	e Holder: NOT APPLICABLE ²LICABLE	6)	Existing Licence Holder Address: NOT APPLICABLE
7)	Type of applicat	tion: NEW OPERATING LICENCE	8)	Operating Licence Number: NOTAVAILABLE
9)	Vehicle Type: M	INIBUS	10)	1 X 15 (SEATED) + 0 (STANDING)
11)	Region: ILEMBE			
12.1	BALLITO VIA SH FROM BALLITO I UMHLALI,SHAKA)047557 - SHAKASKRAAL - TONGAAT AKASKRAAL TO TONGAAT BUSINESS PARK TAXI RANK (PICK UP PASSENGERS) JOII HEAD,COMPENSATION AND FRASERS AND DROPPING C SERS,SHAKASHEAD,COMPENSATION ,UMHLALI, SHAKASI	OFF IN TOW	IN CENTRE AT TONGAAT TAXI RANK AND RETURN ALONG SAME
12.2	FROM BALLITO I OCEAN DRIVE, S TOWNSHIP, GLE	SHEFFIELD DRIVE, MR474, N2 TO SHAKA'S HEAD, R102, UMI	HLALI VILLA	LIITO DRIVE, COMPENSATION BEACH ROAD, DOLPHIN CRESCENT, AGE,R102 TO SHAKA KRAAL, NKOBONGO 2 TO STANGER TOWN CENTRE AND RETURN ALONG SAME ROUTE
12.3	FROM BALLITO I BALLITO DRIVE,			AN DRIVE, DOLPHIN CRESCENT, COMPENSATION BEACH ROAD, N HIGHWAY TO TONGAAT TOWN CENTRE FOR DROP OFF AND
12.4	FROM BALLITO)047561 - BALLITO TO DURBAN BUSINESS PARK TAXI RANK,PICK UP,ALONG M4 SOUTH,2 D BALLITO BUSINESS PARK.	ZIMBALI (PI	CK UP) TO DURBAN CITY CENTRE PICK UP AND RETURN ALONG
12.5			A ROAD,R3	4, TO "A" TAXI RANK DROPPING OFF ONLY AND RETURN EMPTY TO
12.6	2206LS2206LS00	0047564 - BALLITO TO DRIEFONTEIN		
		BUSINESS PARK TAXI RANK, PICK UP,SHAKASKRAAL TA) O BALLITO BUSINESS PARK TAXI RANK.	KI RANK TO	DRIEFONTEIN (DROP OFF AND PICK UP) AND RETURN ALONG
12.7	FROM BALLITO	0047565 - BALLITO TO GLENDALE BUSINESS PARK,PICKING UP AND DROPPING OFF ALON(SAME ROUTE TO BALLITO BUSINESS PARK PICKING UP		ASHEAD, UMHLALI, BHIDAKHONA PRIMARY, GLENDALE SAPS AND NG OFF ALONG THE ROAD.

		transport Department: Transport Province of KwaZulu-Natal		GAZETTE LGKZNG46-2023-FEB REGION: ALL
1)	Application Nun	nber: APP0149901	2)	Gazette Number: LGKZNG46-2023-FEB
3)	Applicant: JP M ID NO. 73041354 Association: ST		4)	Applicant Address: P.O. BOX 4555 KWADUKUZA 4450
5)	Existing Licence ID NO. NOT APP	• Holder: NOT APPLICABLE 'LICABLE	6)	Existing Licence Holder Address: NOT APPLICABLE
7)	Type of applicat	ion: NEW OPERATING LICENCE	8)	Operating Licence Number: NOTAVAILABLE
9)	Vehicle Type: M	INIBUS	10)	1 X 15 (SEATED) + 0 (STANDING)
11)	Region: ILEMBE			
12.1	FROM STANGER GLEDOWMILL R PASS MTUNZINI PROCEED AND	OAD, TURN LEFT INTO R102 PASSING MANDINI ,GING , PASS EMPANGENI USING R102 JOIN N2 TO MTUBATI	BINDLOVU AND UBA PASS HLU I AND DROP OF	EET, TURN LEFT INTO BALCOMB STREET, TURN RIGHT INTO TURN LEFT INTO R66, TURN RIGHT INTO R102 TO MTHUNZINI, HLUWE, PASS MKHUZE, TURN RIGHT INTO P522/1 PASS JOZINI F PASSENGERS PROCEED AND JOIN R22, PROCEED UNTIL ASSENGERS AND BACK TO STANGER TAXI RANK)
12.2	FROM STANGEF ROAD, TURN RI SHAKASKRAAL SIZANI SCHOOL PROCEED AND PICK UP PASSE CALTEX GARAG TO STANGER TA PASS UMHLALI	3HT INTO R102 PASS NTSHAWINI, MELLVILLE, GROUT RAILWAY STATION (PICK AND DROP) PROCEED AND PASS SHELL GARAGE, PASS SALT ROCK HOTEL, JO FURN RIGHT INTO COMPENSATION BEACH BOULEVA VGERS), RETURN USING COMPENSATION BEACH RO E PROCEED TO A TRAFFIC CIRCLE AND TURN LEFT II XI RANK USING BALLITO DRIVE TURN LEFT TO JOIN I	IVILLE START F TURN LEFT IN IN DOLPHIN CF RD ROAD PRO AD, TURN LEF NTO BALLITO E N2 PROCEED T OIN ALBERT LL	RN LEFT INTO BALCOMB STREET, TURN RIGHT INTO GLEDOWMILL PICKING UP AND DROPPING OFF AT ETETE PROCEED TO TO SALT ROCK ROAD CROSS N2 FREEWAY PROCEED PASS RESCENT ROAD, JOIN OCEAN DRIVE, JOIN DOLPHIN CRESCENT CEED AND TURN INTO TAXI STOP NEXT TO SPAR (DROP OFF AND T TO JOIN HAWKINS ROAD, LEFT INTO BALLITO DRIVE PASS USINESS PARK (DROP OFF AND DICK UP PASSSENGERS) RETURN 'URN LEFT TO JOIN SALT ROCK ROAD, TURN RIGHT TO JOIN R102 JTHULI STREET, TURN RIGHT INTO BALCOMB STREET AND TURN
12.3		191820 - STANGER TO PIETERMARITZBURG.	- /	
	STREET, TURN I AND PROCEED	RIGHT INTO MAHTMA GHANDI STREET WHICH BECOM WITH R74 PROCEED AND TURN LEFT INTO R33 PROC	IES ALBERT LU EED PASSING OAD BECOMIN	ET, TURN RIGHT INTO BALCOMB STREET, TURN LEFT INTO CATO JTHULI STREET, JOIN R74, PASS MAPHUMULO, PASS KRANSKOP SEVEN OAK, PASS NEW HANOVER PROCEED WITH R33 AND TURN G CHURCH STREET TURN LEFT TO PIETERMARITZBURG TAXI SAME ROUTE).
12.4	22027Q2206W10	0191815 - STANGER TO DARNALL		
	GLEDOWMILL R	DAD, TURN LEFT INTO R102 TURN LEFT INTO D159 CF	ROSS RAILWAY	EET, TURN LEFT INTO BALCOMB STREET, TURN RIGHT INTO BRIDGE (PICK AND DROP PASSENGERS) PROCEED AND TURN ASSENGERS AT THE CORNER OF NALLAH AND SAMARDEE ROAD
12.5	22027Q2209QU1	0191818 - STANGER TO MANDENI.		
	ROAD, TURN LE PROCEED AND	FT TO JOIN R102 PROCEED PASSING NEWGEUDELAN	ND, DARNAL, ZI	RN LEFT INTO BALCOMB STREET, TURN RIGHT INTO GLEDOWMILL NKWAZI, FORT PEARSON TUGELA, TURN LEFT TO JOIN D258 ROBOTS, PROCEED AND TURN LEFT INTO MANDENI TAXI RANK, NG THE SAME ROUTE.
12.6	22027Q220HJ00	197122 - STANGER TO BALLITO BAY.		
	FROM STANGER TAXI RANK AT THE CORNER OF CATO AND BALCOMB STREET, TURN LEFT INTO BALCOMB STREET, TURN RIGHT INTO GLEDOWMILL ROAD, TURN RIGHT INTO R102 PASS NTSHAWINI, MELLVILLE, GROUTVILLE START PICKING UP AND DROPPING OFF AT ETETE PROCEED TO SHAKASKRAAL RAILWAY STATION (PICK AND DROP) PROCEED AND TURN LEFT INTO SALT ROCK ROAD CROSS N2 FREEWAY PROCEED PASS SIZANI SCHOOL, PASS SHELL GARAGE, PASS SALT ROCK HOTEL, JOIN DOLPHIN CRESCENT ROAD, JOIN OCEAN DRIVE, JOIN DOLPHIN CRESCENT PROCEED AND TURN RIGHT INTO COMPENSATION BEACH BOULEVARD ROAD PROCEED AND TURN INTO TAXI STOP NEXT TO SPAR (DROP OFF AND PICK UP PASSENGERS), RETURN USING COMPENSATION BEACH BOULEVARD ROAD PROCEED AND TURN INTO TAXI STOP NEXT TO SPAR (DROP OFF AND PICK UP PASSENGERS), RETURN USING COMPENSATION BEACH BOULEVARD ROAD PROCEED AND TURN INTO TAXI STOP NEXT TO SPAR (DROP OFF AND PICK UP PASSENGERS), RETURN USING COMPENSATION BEACH ROAD, TURN LEFT TO JOIN HAWKINS ROAD, LEFT INTO BALLITO DRIVE PASS CALTEX GARAGE PROCEED TO A TRAFFIC CIRCLE AND TURN LEFT INTO BALLITO BUSINESS PARK (DROP OFF AND PICK UP PASSENGERS) RETURN TO STANGER TAXI RANK USING BALLITO DRIVE TURN LEFT TO JOIN N2 PROCEED TURN LEFT TO JOIN SALT ROCK ROAD, TURN RIGHT TO JOIN R102 PASS UMHLALI POLICE STATION, PASS STANGER POLICE STATION JOIN ALBERT LUTHULI STREET, TURN RIGHT INTO BALCOMB STREET AND TURN LEFT INTO STANGER TAXI RANK (DROP OFF AND PICK UP FASSENGERS)).			
12.7	FROM STANGER STATION JOIN R		RIGHT INTO N	HIEF ALBERT STREET PROCEED STANGER PASSING POLICE ISHAWINI AREA THEN LEFT AT MAGANGA COTTAGE TO DROP AND
12.8	FROM STANGER			2, TURN LEFT BEFORE PASSING GROUTVILLE HIGH SCHOOL THEN GERS AND RETURN TO STANGER TAXI RANK ON THE SAME
12.9	FROM STANGER MILL ROAD PAS	SING GLEDOW SUGAR MILL DROP OFF PASSENGERS	5 TO GLEDOW I	LEDOW MILL ROAD CROSS R102 THEN PROCEED ALONG GLEDOW MINI MARKET AND DROP OFF AND PICK UP PASSENGERS ERS AND RETURN TO STANGER TAXI RANK IN THE SAME ROUTE.
12.10	FROM STANGER PROCEED TO BI	YTHEDALE BEACH TO DROP OFF AND PICK UP PASS		OW MILL ROAD TURN LEFT INTO R102 TURN RIGHT INTO R74 RETURN TO STANGER TAXI RANK ON THE SAMEROUTE.
12.11	FROM STANGER	IS112456 - STANGER TO NEWGEELERLAND TAXI RANK LEFT BALCOMB STREET, TURN RIGHT TO ND DROP OFF AND PICK UP PASSENGERS AND RETU		L ROAD TURN RIGHT TO R102 TURN RIGHT INTO NEW ER TYAXI RANK ON THE SAME ROUTE.

		transport Department: Transport	GAZETTE LGKZNG46-2023-FEB
~	Source State	Province of KwaZulu-Natal	REGION: ALL
12.12	FROM STANGEI MAHATMA GAN INTO SHAKAVIL	DI ROAD TURN RIGHT INTO CATO STREET ALONG SHAK	EFT INTO GLEDOW MILL RAOD TURN RIGHT INTO KING SHAKA, TURN LEFT INTO AVILLE, DROP OFF PASSENGER AND PICK UP TURN LEFT TO BAUHINIA RIGHT RIGHT TO MAFAVUKE, RIGHT TO NOBAMBA RIGHT TO MFECANE AND DROP CON THE SAME ROUTE.
12.13	FROM STANGE	IS112518 - STANGER TO LINDELANI R TAXI RANK RIGHT INTO BALCOMB STREET LEFT INTO O LINDELANI ROAD DROP OFF AND PICK UP PASSENGE	GLEDMILL ROAD, TURN RIGHT INTO KING SHAKA PROCEED INTO DOESBURG ERS AND RETURN TO STANGER TAXI RANK ON THE SAME ROUTE.
12.14	FROM STANGE		GLEDOMILL ROAD, TURN RIGHT INTO KING SHAKA ROAD PROCEED ALONG UMELELO CLINIC LEFT INTO DORINGKOP DROP AND PICK UP PASSENGERS
12.15	FROM STANGE		JRN RIGHT INTO R102 PROCEED ALONG R102,, TURN LEFT AND PASS HARLOTEDALE RAILWAY STATION, TURN LEFT TO CHARLOTEDALE INFORMAL NGER TAXI RANK ON THE SAME ROUTE.
12.16	FROM STANGEI RIGHT TO R102	PASSING CRANBROOK ROAD PROCEED ALONG CRANB	EF ALBERT STREET PROCEED PASSING STANGER POLICE STATION, TURN OOK ROAD AND PASS ZILUNGISELE PRIOMARY SCHOOL AND MGIGIMBE DROP PASSENGERS AND RETURN TO STANGER TAXI RANK ON THE SAME
12.17	FROM STANGE		FT TO ALBERT LUTHULI STREET JOIN R102 PROCEED AND TURN RIGHT TO THE T JUNCTION PASS THE GRAVE YARD AT MELANDA TO DROP OF AND SAME ROUTE.
12.18	FROM STANGE STRAIGHT UNT FREEWAY, TUR	L YOU JOIN N2 SOUTH FREEWAY PROCEED AND TURN	GLEDOW MILL ROAD, LEFT TO R102 TURN RIGHT TO JOIN R74 PROCEED TO THE FIRST LEFT TURN OFF, TURN RIGHT TO D226 AND CROSS OVER N2 TO ETHEMBENI TWO DROP OFF AND PICK UP PASSENGERS AND RETURN TO
12.19	FROM STANGEI STATION TURN	NS112704 - STANGER TO TINLEY MANOR R TAXI RANK LEFT INTO BALCOMB STREET TURN LEFT I RIGHT TO JOIN R102 TURN LEFT TINLEY MANOR ROAD I ROP OFF AND PICK UP PASSENGERS AND RETURN TO S	NTO CHIEF ALBERT LUTHULI STREET PROCEED PASSING STANGER POLICE PASS UNDERNEATH THE BRIDGE PROCEED STRAIGHT TO TINLEY MANOR STANGER TAXI RANK ON THE SAME ROUTE.
12.20	FROM STANGE	NS112735 - STANGER TO EMPANGENI R TAXI RANK TURN LEFT TO BALCOMB STREET TURN RAI FT TO R34 TURN RIGHT TO UNNAMED ROAD AFTER MAX RANK. DROP OF AND PICK UP PASSENGERS AND RETUF	GHT TO GLEDOW MILL TURN LEFT TO R102 NORTH, PROCEED STRAIGHT WELL TURN RIGHT TO COMMERCIAL ROAD AND TURN RIGHT INTO RN TO STANGER TAXI RANK ON THE SAME ROUTE.
12.21	FROM STANGE		T INTO GLEDOW MILL ROAD LEFT INTO R102 RIGHT INTO R74 PROCEED TO ITIL TURN RIGHT TO JOIN TO JOIN R618 TURN LEFT TO INYATHI ROAD AND TURN TO STANGER TAXI RANK ON THE SAME ROUTE.
12.22	FROM STANGEI INTO R74 PASS TURN LEFT TO	STANGER KEARSENEY, DROP OFF PASSENGERS PASS	LEFT TO GLEDOW MILL TURN RIGHT INTO KING SHAKA STREET TURN LEFT KWANYONGO SPAZA SHOP AT MADUNDUBE AND DROP OF PASSENGERS WBINI STOP AT MADUNDUBE, DROP OFF AND PICK UP AT RETURN TO
12.23	FROM STANGE	IS112890 - STANGER TO SANSOSI R TAXI RANK LEFT TO BALCOMB STREET TURN LEFT TO AD TURN LEFT TO SANSOSI PICK UP AND DROP OFF PA	GLEDOW MILL ROAD, TURN RIGHT TO KING SHAKA ROAD PROCEED ALONG SSENGERS AND RETURN TO STANGER TAXI RANK ON THE SAME ROUTE.
12.24	FROM STANGEI STATION, TURN) CHIEF ALBERT LUTHULI STREET PROCEED PASSING STANGER POLICE N COMPENSATION ROAD PROCEED TO DRIEFONTEIN TAXI RANK DROP AND SAME ROUTE.
12.25	FROM STANGE ALONG R102 TU	IRN LEFT SALT ROCK ROAD AND CROSSOVER N2 FREEN RS PASSING CBD TO BP GARAGE TO SHEFIELD BEACH	GHT TO GLEDOW MILL ROAD PROCEED AND TURN RIGHT TO JOIN R102 WAY INTO SHEFIELD BEACH ROAD PROCEED SHEFIELD BEACH ROAD DROP DROP OFF AND PICK UP PASSENGERS AND RETURN TO STANGER TAXI RANK
12.26	FROM STANGEI R74, PROCEED		LEFT INTO GLEDOW MILL ROUTE, RIGHT INTO KING SHAKA STREET LEFT INTO VN TAXI RANK DROP OFF AND PICK UP PASSENGERS RETURN TO STANGER
12.27	FROM STANGE	NS113076 - STANGER TO TETE R TAXI RANK TURN INTO BALCOMB STREET TURN LEFT 02 PROCEED TUR4 RIGHT TETE TOWNSHIP DROP OFF /	INTO CHIEF ALBERT LUTHULI PROCEED PASSING STANGER POLICE STATION AND PICK UP PASSENGER AND RETURN TO STANGER TAXI RANK ON THE
12.28	FROM STANGE R102 TURN RIG		INTO CHIEF ALBERT STREET PASSING STANGER POLICE STATION TURN INTO FT PROCEED TO SHOMBELA TOWNSHIP DROP OFF AND PICK UP PASSENGER
12.29	FROM STANGE R102 TURN RIG		INTO CHIEF ALBERT STREET PASSING STANGER POLICE STATION TURN INTO DWNSHIP DROP OFF AND PICK UP PASSENGER AND RETURN TO STQANGER
12.30	KZNNRCBC6011 FROM STANGEI R102 INTO SHA	NS113200 - STANGER TO SHAKASKRAAL (NKOBONGO) R TAXI RANK TURN INTO BALCOMB STREET TURN LEFT	INTO CHIEF ALBERT STREET PASSING STANGER POLICE STATION TURN INTO EED TO NKOBONGO TOWNSHIP DROP OFF AND PICK UP PASSENGER AND

		transport Department: Transport Province of KwaZulu-Nata	al	GAZETTE LGKZNG46-2023-FEB REGION: ALL
12.31	S1 KZNNRCBC601NS113231 - STANGER TO GROUTVILLE FROM STANGER TAXI RANK TURN INTO BALCOMB STREET TURN LEFT INTO CHIEF ALBERT STREET PASSING STANGER POLICE STATIONTURN RIG TO JOIN R102 PASSING NONHLEVU HIGH SCHOOL AT GROUTVILLE DROP OFF AND PICK UP PASSENGER AND TURN RIGHT TO D393 AT GROUTVILL DROP OFF AND PICK UP PASSENGERS AND RETURN TO STANGER TAXI RANK ON THE SAME ROUTE.			
	2 KZNNRCBC601NS113417 - STANGER TO NYATHIKAZI FROM STANGER TAXI RANK TURN INTO BALCOMB STREET TURN RIGHT GELDOW MILL ROAD, TURN LEFT INTO R102, TURN LEFT TO DARNALL ROAD, TURN LEFT AND PROCEED NYATHIKAZI PROCEED TO NYATHIKAZI DROP OFF AND PICK UP PASSENGER AND RETURN TO STANGER TAXI RANK ON THE SAME ROUTE			
12.33	KZNNRCBC601N	IS113479 - STANGER TO HLOMENDLI	NI.	

FROM STANGER TAXI RANK TURN LEFT INTO BALCOMB STREET TURN RIGHT INTO GLEDOW MILL ROAD, TURN LEFT INTO R102 PROCEED, TURN LEFT BDWOOD ROAD PASS BP GARAGE PROCEED HLOMENDLINI TOWNSHIP DROP OF AND PICK UP PASSENGERS AND RETURN TO STANGER TAXI RANK ON THE SAME ROUTE.

		transport Department: Transport Province of KwaZulu-Natal		GAZETTE LGKZNG46-2023-FEB REGION: ALL
1)	Application Nun	nber: APP0149926	2)	Gazette Number: LGKZNG46-2023-FEB
3)	Applicant: KG T ID NO. 52020607 Association: W/		4)	Applicant Address: LIMEHILL WARD 35 LADYSMITH
5)	Existing Licence ID NO. NOT APF	e Holder: NOT APPLICABLE PLICABLE	6)	3370 Existing Licence Holder Address: NOT APPLICABLE
7)	Type of applicat	ion: NEW OPERATING LICENCE	8)	Operating Licence Number: NOTAVAILABLE
9)	Vehicle Type: M	INIBUS	10)	1 X 15 (SEATED) + 0 (STANDING)
11)	Region: UTHUK	ELA		
12.1	2202DH2202DH00055740 - UITVAL TO LADYSMITH FROM UITVAL TAXI RANK, ESAMBENENI, P361 KWAHLATHINI 1&2, THOLENI, SLANFORD DOUGLAS, MAHWENI HIGH SCHOOL, EZIHLABATHINI, TURN LEFT TO HELPMEKAAR ROAD, SGWEJE SECONDARY SCHOOL, BACK TO HELPMEKAAR ROAD TURN LEFT TO SOMSHOEK VAALKOP, SPANDIKRONI, BACK TO HELPMEKAAR ROAD TO EKUVUKENI TO WAAIHOEK NOQHAZA, FITTY PARK, BACK TO HELMEKAAR ROAD, JOIN N11, STRAIGHT TO CRAWSHAW STREET, TO LYLLE STREET TURN LEFT TO PLAZA TAXI RANK (DROP OFF), BACK LYLLE STREET TO ILLING ROAD TAXI RANK AND RETURN. ALTERNATIVE: FROM UITVAL TAXI RANK, ESAMBANENI P361, DOUGLAS MAWENI HIGH SCHOOL, EZIHLABATHINI, TURN LEFT TO HELPMEKAAR ROAD, TO			
12.2	LYLLE STREET /			STEDVILLE (DROP OFF), STRAIGHT TO CRAWSHAW STREET TO STREET TO ILLINGS ROAD TACXI RANK AND RETURN.
	LYLLE STREET, ALTERNATIVE :F STREET INTO C. TURN RIGHT TO	TO ILLING ROAD TAXI RANK AND RETURN ALONG T ROM WAAIHOEK NOQHAZA, TO HELPMEKAAR, TO S F.C.C, BACK TO HYDE STREET AND FAIRDOUGH ST	HE SAME ROUTE SHEPSTONE RO/ REET , LEFT TO STREET AND CR	AD, TURN LEFT TO FAIRDOUGH STREET, TURN RIGHT TO HYDE EGERTON STREET, RIGHT DIAMANA STREET, CONVENT STREET XOSS MURCHISON TO PORT ROAD, LEFT TO BATTERY STREET, TO
12.3	FROM EKUVUKE			STRAIGHT TO CRAWSHAW STREET TOLYLLE STREET, TURN LEFT ET TO ILLING STREET TAXI RANK AND RETURN ALONG THE SAME

		transport Department: Transport Province of KwaZulu-Natal		GAZETTE LGKZNG46-2023-FEB REGION: ALL
1)	Application Nur	mber: APP0149971	2)	Gazette Number: LGKZNG46-2023-FEB
3)	Applicant: TS G ID NO. 6806115	GETSEMANE	4)	Applicant Address: 34 KARANTEEN GARDENS NEWLANDS EAST DURBAN 4037
5)	Existing Licenc ID NO. 7009145	e Holder: BW MTHEMBU 474080	6)	Existing Licence Holder Address: 18 WHIPTAIL AVE NEWLANDS EAST DURBAN KWA-ZULU NATAL 4001
7)	Type of applica	tion: NORMAL TRANSFER	8)	Operating Licence Number: LGKZN1403000361
9)	Vehicle Type: N		10)	1 X 15 (SEATED) + 0 (STANDING)
11)	Region: GREAT			
12.1	FROM EMTSHE			T TO RAILWAY ROAD,LEFT TO RAILWAY ROAD TO BRIDGE CITY ROAD TAKE LEFT TO M25 BACK TO EMTSHEBHENI TAXI RANK.
12.2	220BGR220BGR	200194094 - EMTSHEBHENI PICK UP POINTS.		
	PICK UP POINT	ONE.		
		BHENI TAXI RANK ON M25 PROCEED TO P138 LEFT T(DAD, JOIN P138, TURN RIGHT TO M25 AND BACK EMTS		ZULU ROAD, PROCEED TO NAMIBIA FROM NAMIBIA BACK TO RANK.
	PICK UP POINT	TWO.		
		BHENI TAXI RANK ON M25,STRAIGHT TO P138, LEFT T I ROAD TURN RIGHT TO P138 JOIN M25 BACK TO EMT		AIN ROAD UNTIL EMEPHINI DAM, FROM EMEPHINI DAM BACK TO I RANK.
	PICK UP POINT	THREE.		
	TO P138 JOIN M	125 BACK TO EMTSHEBHENI TAXI RANK.	NG AT THE INTE	ERSECTION P138 AND MOLWENI ROAD AT GWALA'S HOUSE BACK
12.3		200194096 - EMTSHEBHENI TO EMTSHEBHENI		
	RIGHT TO P100	RIGHT M27, LEFT M25 AND RIGHT INTO EMTSHEBHEI		IAMED ROAD, PASS OLD POST OFFICE UNTIL GOGO VUMA STORE,
	PICK UP POINT			
	M25 BACK TO E	MTSHEBHENI.	D TO CONGO AI	ND RETURN BACK UNNAMED ROAD TURN RIGHT TO M27 RIGHT TO
	PICK UP POINT	THREE.		
		BHENI TAXI RANK ON M25, RIGHT TO M27, LEFT ON U OIN M25 BACK TO EMTSHEBHENI TAXI RANK.	NNAMED ROAD	UNTIL NYONITHWELENYE AND RETURN TO UNNAMED ROAD
	PICK UP POINT	FOUR.		
				E EXTENSION, PASS MBONAMBI GENERAL DEALER UNTIL SS R, LEFT TO M27 JOIN M25 BACK TO EMTSHEBHENI TAXI RANK.
	PICK UP POINT	FIVE.		
	FROM EMTSHE		D TO ETAFULE	NI/ EKUKHANYENI AND RETURN BACK TO M27 JOIN M25 BACK TO
	PICK UP POINT	SIX.		
	FROM NGOQOK	AZI JOIN UNNAMED ROAD LEFT TO M27 JOIN M25 BA		NAMED ROAD BETWEEN SS STORE & NGOQOKAZI,RETURN BACK ENI RANK.
12.4		182 - EMTSHEBHENI TO KWAMASHU TAXI RANK		
	FROM EMTSHEBHENI TAXI RANK INTO M25 (CURNICK NDLOVU HIGHWAY) PICK UPMPASSENGERS, LEFT TO 108818 PICK UP PASSENGERS, RIGHT TO 108466 PICK UP PASSENGERS, THEN LEFT TO CURNICK NDLOVU HIGHWAY PICK UP PASSENGERS, LEFT TO NTOMBI BIKO STREET PICK UP PASSENGERS, LEFT TO XOLANI MNGADI AVENUE PICK UP PASSENGERS, LEFT TO NTOMBI STREET, LEFT TO M25, LEFT TO INDUSTRIAL PARK ROAD SET DOWN PASSENGERS, RIGHT TO ABERDARE DRIVE SET DOWN PASSENGERS, INTO HUNSLET DRIVE, JOIN MALANDELA ROAD, RIGHT TO KWAMASHU CROSSROADS TAXI RANK AND RETURN ON THE SAME ROUTE.			
12.5		31 - EMTSHEBHENI TO KWA MASHU HOSTEL		
	108466 PICK UP LEFT TO XOLAN MALANDELA RC	PASSENGERS, LEFT TO CURNICK NDLOVU HIGHWA	Y PICK UP PASS NTOMBI STREE	PASSENGERS, LEFT TO 108818 PICK UP PASSENGERS, RIGHT TO SENGERS, LEFT TO NTOMBI BIKO STREET PICK UP PASSENGERS, T, LEFT TO M25 PICK UP AND SET DOWN PASSENGERS, LEFT TO NGERS, LEFT TO JABULA ROAD, JOIN NTOKOZO ROAD INTO
<u> </u>				

		transport Department: Transport Province of KwaZulu-Natal	GAZETTE LGKZNG46-2023-FEB REGION: ALL
12.6	FROM EMTSHEE 108466 PICK UP LEFT TO XOLAN SIPHOSETHU RO	PASSENGERS, LEFT TO CURNICK NDLOVU H I MNGADI AVENUE PICK UP PASSENGERS, LE DAD SET DOWN PASSENGERS, LEFT TO HILL	/U HIGHWAY) PICK UP PASSENGERS LEFT TO 108818 PICK UP PASSENGERS, RIGHT TO HIGHWAY PICK UP PASSENGERS, LEFT TO NTOMBI BIKO STREET PICK UP PASSENGERS, EFT TO NTOMBI STREET, LEFT TO M25, TO R102, PASS WHITEHOUSE, RIGHT TO HEAD DRIVE SET DOWN PASSENGERS TO GOLF COURSE DRIVE, LEFT TO SIPHOSETHU DN STREET TAXI RANK AND RETURN ON THE SAME ROUTE.
12.7	FROM EMTSHEE 108466 PICK UP LEFT TO XOLAN RIGHT TO FERN	PASSENGERS, LEFT TO CURNICK NDLOVU H I MNGADI AVENUE PICK UP PASSENGERS, R DRIVE, RIGHT TO FARNHAM DRIVE SET DOV	/U HIGHWAY) PICK UP PASSENGERS, LEFT TO 108818 PICK UP PASSENGERS, RIGHT TO HIGHWAY PICK UP PASSENGERS, LEFT TO NTOMBI BIKO STREET PICK UP PASSENGERS, IGHT TO JUBA BLOSE STREET PICK UP PASSENGERS, RIGHT TO PAT MARSHALL STREET, WP PASSENGERS, LEFT TO LENHAM DRIVE, LEFT TO PHOENIX HIGHWAY, RIGHT TO 470 – 479 AND RETURN ON THE SAME ROUTE.

		transport Department: Transport Province of KwaZulu-Natal		GAZETTE LGKZNG46-2023-FEB REGION: ALL
1)	Application Nun	nber: APP0150001	2)	Gazette Number: LGKZNG46-2023-FEB
3)	Applicant: MC N ID NO. 83103004 Association: DC		4)	Applicant Address: 1014 VELANI TOWNSHIP ETETE KWADUKUZA 4450
5)	Existing Licence ID NO. NOT APP	e Holder: NOT APPLICABLE PLICABLE	6)	Existing Licence Holder Address: NOT APPLICABLE
7)	Type of applicat	tion: NEW OPERATING LICENCE	8)	Operating Licence Number: NOTAVAILABLE
9)	Vehicle Type: M	IINIBUS	, 10)	1 X 15 (SEATED) + 0 (STANDING)
11)	Region: ILEMBE			
12.1	BALLITO VIA SH FROM BALLITO UMHLALI,SHAKA)047557 - SHAKASKRAAL - TONGAAT AKASKRAAL TO TONGAAT BUSINESS PARK TAXI RANK (PICK UP PASSENGERS) JOIN I HEAD,COMPENSATION AND FRASERS AND DROPPING OF SERS,SHAKASHEAD,COMPENSATION ,UMHLALI, SHAKASKF	F IN TOW	IN CENTRE AT TONGAAT TAXI RANK AND RETURN ALONG SAME
12.2	FROM BALLITO OCEAN DRIVE, S TOWNSHIP, GLE	SHEFFIELD DRIVE,MR474,N2 TO SHAKA'S HEAD,R102,UMHL	ALI VILLA	ALIITO DRIVE, COMPENSATION BEACH ROAD, DOLPHIN CRESCENT, AGE,R102 TO SHAKA KRAAL, NKOBONGO 2 TO STANGER TOWN CENTRE AND RETURN ALONG SAME ROUTE
12.3	FROM BALLITO BALLITO DRIVE,			AN DRIVE, DOLPHIN CRESCENT, COMPENSATION BEACH ROAD, N HIGHWAY TO TONGAAT TOWN CENTRE FOR DROP OFF AND
12.4	FROM BALLITO)047561 - BALLITO TO DURBAN BUSINESS PARK TAXI RANK,PICK UP,ALONG M4 SOUTH,ZIN O BALLITO BUSINESS PARK.	/IBALI (PI	CK UP) TO DURBAN CITY CENTRE PICK UP AND RETURN ALONG
12.5			ROAD,R3	4, TO "A" TAXI RANK DROPPING OFF ONLY AND RETURN EMPTY TO
12.6	2206LS2206LS00	0047564 - BALLITO TO DRIEFONTEIN		
		BUSINESS PARK TAXI RANK, PICK UP,SHAKASKRAAL TAXI I O BALLITO BUSINESS PARK TAXI RANK.	RANK TO	DRIEFONTEIN (DROP OFF AND PICK UP) AND RETURN ALONG
12.7	FROM BALLITO)047565 - BALLITO TO GLENDALE BUSINESS PARK, PICKING UP AND DROPPING OFF ALONG M SAME ROUTE TO BALLITO BUSINESS PARK PICKING UP &		ASHEAD, UMHLALI, BHIDAKHONA PRIMARY, GLENDALE SAPS AND NG OFF ALONG THE ROAD.

		transport		GAZETTE
- 9		Department: Transport		LGKZNG46-2023-FEB
4		Province of KwaZulu-Natal		REGION: ALL
1)	Application Nun	nber: APP0150010	2)	Gazette Number: LGKZNG46-2023-FEB
3)	Applicant: SFE I ID NO. 85031559 Association: DC		4)	Applicant Address: 1257 TEN ACRE THEMBENI KWADUKUZA 4450
5)	Existing Licence ID NO. NOT APP	e Holder: NOT APPLICABLE PLICABLE	6)	Existing Licence Holder Address: NOT APPLICABLE
7)	Type of applicat	tion: NEW OPERATING LICENCE	8)	Operating Licence Number: NOTAVAILABLE
9)	Vehicle Type: M	IINIBUS	10)	1 X 15 (SEATED) + 0 (STANDING)
11)	Region: ILEMBE			
12.1	12.1 2100JU2206LS10047557 - SHAKASKRAAL - TONGAAT BALLITO VIA SHAKASKRAAL TO TONGAAT FROM BALLITO BUSINESS PARK TAXI RANK (PICK UP PASSENGERS) JOIN R102 SHAKASKRAAL (PICKING UP AND DROPPING OFF) UMHLALI,SHAKAHEAD,COMPENSATION AND FRASERS AND DROPPING OFF IN TOWN CENTRE AT TONGAAT TAXI RANK AND RETURN ALONG SAME ROUTE TO FRASERS,SHAKASHEAD,COMPENSATION, UMHLALI, SHAKASKRAAL AND FINALLY TO BALLITO BUSINESS PARK TAXI RANK.			
12.2	FROM BALLITO I OCEAN DRIVE, S TOWNSHIP,GLE	SHEFFIELD DRIVE, MR474, N2 TO SHAKA'S HEAD, R1	02,UMHLALI VILLA	LIITO DRIVE, COMPENSATION BEACH ROAD, DOLPHIN CRESCENT, GE,R102 TO SHAKA KRAAL, NKOBONGO ? TO STANGER TOWN CENTRE AND RETURN ALONG SAME ROUTE
12.3	FROM BALLITO I BALLITO DRIVE,			N DRIVE, DOLPHIN CRESCENT, COMPENSATION BEACH ROAD, HIGHWAY TO TONGAAT TOWN CENTRE FOR DROP OFF AND
12.4	FROM BALLITO)047561 - BALLITO TO DURBAN BUSINESS PARK TAXI RANK,PICK UP,ALONG M4 S(O BALLITO BUSINESS PARK.	OUTH,ZIMBALI (PIC	CK UP) TO DURBAN CITY CENTRE PICK UP AND RETURN ALONG
12.5			O TAWA ROAD,R34	I, TO "A" TAXI RANK DROPPING OFF ONLY AND RETURN EMPTY TO
12.6	2206LS2206LS00	0047564 - BALLITO TO DRIEFONTEIN		
		BUSINESS PARK TAXI RANK, PICK UP,SHAKASKRA O BALLITO BUSINESS PARK TAXI RANK.	AL TAXI RANK TO	DRIEFONTEIN (DROP OFF AND PICK UP) AND RETURN ALONG
12.7	FROM BALLITO	0047565 - BALLITO TO GLENDALE BUSINESS PARK,PICKING UP AND DROPPING OFF § SAME ROUTE TO BALLITO BUSINESS PARK PICKI		ASHEAD, UMHLALI, BHIDAKHONA PRIMARY, GLENDALE SAPS AND IG OFF ALONG THE ROAD.

×.		tuananaut		0.4.75775	
2		transport		GAZETTE	
2		Department: Transport		LGKZNG46-2023-FEB	
	Allowing States	Province of KwaZulu-Natal		REGION: ALL	
1)	Application Nur	nber: APP0150039	2)	Gazette Number: LGKZNG46-2023-FEB	
3)	Applicant: P SE ID NO. 97082702		4)	Applicant Address: 189 PRINCE STREET	
		NERCITY CIRCLE MINIBUS ASSOCIATION		SOUTH BEACH DURBAN 4001	
5)	Existing Licence	e Holder: M JAICHAND	6)	Existing Licence Holder Address: 600 EDEN HEIGHTS	
	ID NO. 00011902	200000		4 MORRISON STREET	
				DURBAN KWAZULU NATAL	
7)	Type of applicat	tion: NORMAL TRANSFER	8)	4001 Operating Licence Number: LGKZN1303000499	
9)	Vehicle Type: M		10)	1 X 13 (SEATED) + 0 (STANDING)	
11)	Region: DURBA				
12.1	FROM RANK NO	0053080 - DURBAN ALICE STREET AND MARKET). 44B, SOUTH SIDE OF ALICE STREET AND MAR POINT ROAD AT SOUTHAMPTON STREET.		TO RANK NO. 44D IN POINT ROAD AT FISHER STREET OR TO	
	ALONG ALICE STREET, INTO OLD FORT ROAD, LEFT INTO NMR AVENUE OR STANGER STREET, RIGHT INTO SOMTSEU ROAD, RIGHT INTO BRICK ROAD/PLAYFAIR ROAD, RIGHT INTO OLD FORT ROAD, LEFT INTO BRICKHILL ROAD, INTO POINT ROAD, INTO RANK 44D ON POINT ROAD AT FISHEI STREET OR PROCEED TO RANK 44C ONTO POINT ROAD AT SOUTHAMPTON STREET.				
		A, SOUTH SIDE OF LEOPOLD STREET BEFORE M AD AT SOUTHAMPTON STREET.	ARKET ROAD TO RA	NK 44D INTO POINT ROAD AT FISHER STREET OR TO RANK 44C	
	44C INTO POINT	COAD, LEFT INTO WEST STREET, RIGHT INTO PO ROAD AT SOUTHAMPTON STREET.	INT ROAD INTO RAN	IK 44D ON POINT ROAD AT FISHER STREET OR PROCEED TO RANK	
	OR				
	ROAD/PLAYFAIF STREET OR PRO	R ROAD, RIGHT INTO OLD FORT ROAD, LEFT INTO DCEED TO RANK 44C INTO POINT ROAD AT SOU	O BRICKHILL ROAD, THAMPTON STREET		
12.2	FROM RANK 44I	0053081 - DURBAN RANK 44D POINT ROAD TO DU D IN POINT ROAD AT FISHER STREET TO RANKS NTO LEOPOLD STREET, [TO RANK 44A ON, LEOP	44A AND 44B, ALON	: 44B G POINT ROAD, LEFT INTO PINE STREET, RIGHT INTO RUSSELL	
	OR				
		TE ROAD, RIGHT INTO WARWICK AVENUE, INTO DRNER OF ALICE STREET AND MARKET ROAD.	CENTENARY ROAD	INTO MARKET ROAD, LEFT INTO ALICE STREET, TO RANK 44B ON	
	ALONG POINT R INTO ORDINANO	COAD, INTO BRICKHILL ROAD, LEFT INTO SOMTS CE ROAD INTO LEOPOLD STREET TO RANK 44A (EU ROAD, LEFT INT ON LEOPOLD STREE	D – STANGER STREET, INTO PRINCE ALFRED STREET, RIGHT T.	
	OR				
	LEOPOLD STRE	E ROAD LEFT INTO NMR AVENUE INTO WALNUT ET NEAR BEREA STATION	ROAD RIGHT INTO C	RDINANCE ROAD – INTO LEOPOLD STREET – TO RANK 44A ON	
				IRN BEFORE SYDENHAM ROAD BACK INTO CENTENARY ROAD,	
		OAD, LEFT INTO ALICE STREET, TO RANK 44B O			
	ALONG POINT F	C IN POINT ROAD AT SOUTHAMPTON STREET TO COAD, INTO SHEPSTONE STREET, RIGHT INTO B FAREWELL STREET, RIGHT INTO SMITH STREET	ELL STREET, LEFT IN	TO PRINCE STREET, INTO GILLESPIE STREET, LEFT INTO WEST	
	OR				
		INT ROAD, INTO BRICKHILL ROAD, LEFT INTO SC	MTSEU ROAD, LEFT	INTO - STANGER STREET, INTO PRINCE ALFRED STREET.	
	STATION.	TO WALNUT ROAD - RIGHT INTO ORDINANCE R	OAD, INTO LEOPOLI	D STREET – TO RANK 44A ON LEOPOLD STREET NEAR BEREA	
	ROAD, LEFT INT	RWICK AVENDE, INTO CENTENARY ROAD, TURN O ALICE STREET, TO RANK 44B ON SOUTH EAS		DENHAM ROAD BACK INTO CENTENARY ROAD, INTO MARKET STREET AND MARKET ROAD.	
	OR ALONG POINT ROAD, INTO SHEPSTONE STREET INTO MAZZEPA STREET, RIGHT WINDER STREET, LEFT INTO POINT ROAD, LEFT INTO PINE STREET,				
		OAD, INTO SHEPSTONE STREET INTO MAZZEPA SSELL STREET, LEFT INTO LEOPOLD STREET TO			
		RWICK AVENUE, INTO CENTENARY ROAD. "U"TU	IRN BEFORE SYDFN	HAM ROAD BACK INTO CENTENARY ROAD, INTO MARKET ROAD,	
	LEFT INTO ALIC	E STREET, TO RANK 44B ON SOUTH EAST CORN RS TO BE PICKED UP/DROPPED OFF ALONG THE	IER OF ALICE STREE	T AND MARKET ROAD.	

		transport Department: Transport Province of KwaZulu-Natal		GAZETTE LGKZNG46-2023-FEB REGION: ALL
1)	Application Nun	nber: APP0150043	2)	Gazette Number: LGKZNG46-2023-FEB
3)	Applicant: J PIL ID NO. 58021757 Association: DC		4)	Applicant Address: P.O. BOX1089 BALLITO 4420
5)	Existing Licence ID NO. NOT APF	e Holder: NOT APPLICABLE PLICABLE	6)	Existing Licence Holder Address: NOT APPLICABLE
7)	Type of applicat	tion: NEW OPERATING LICENCE	8)	Operating Licence Number: NOTAVAILABLE
9)	Vehicle Type: M	IINIBUS	10)	1 X 15 (SEATED) + 0 (STANDING)
11)	Region: ILEMBE			
12.1	1 2100JU2206LS10047557 - SHAKASKRAAL - TONGAAT BALLITO VIA SHAKASKRAAL TO TONGAAT FROM BALLITO BUSINESS PARK TAXI RANK (PICK UP PASSENGERS) JOIN R102 SHAKASKRAAL (PICKING UP AND DROPPING OFF) UMHLALI,SHAKAHEAD,COMPENSATION AND FRASERS AND DROPPING OFF IN TOWN CENTRE AT TONGAAT TAXI RANK AND RETURN ALONG SAME ROUTE TO FRASERS,SHAKASHEAD,COMPENSATION, UMHLALI, SHAKASKRAAL AND FINALLY TO BALLITO BUSINESS PARK TAXI RANK.			
12.2	FROM BALLITO OCEAN DRIVE, S TOWNSHIP, GLE	SHEFFIELD DRIVE,MR474,N2 TO SHAKA'S HEAD,R102,UMI	HLALI VILLA	LIITO DRIVE, COMPENSATION BEACH ROAD, DOLPHIN CRESCENT, IGE,R102 TO SHAKA KRAAL, NKOBONGO 2 TO STANGER TOWN CENTRE AND RETURN ALONG SAME ROUTE
12.3	FROM BALLITO BALLITO DRIVE,			AN DRIVE, DOLPHIN CRESCENT, COMPENSATION BEACH ROAD, N HIGHWAY TO TONGAAT TOWN CENTRE FOR DROP OFF AND
12.4	2206LS2206LS00047561 - BALLITO TO DURBAN FROM BALLITO BUSINESS PARK TAXI RANK,PICK UP,ALONG M4 SOUTH,ZIMBALI (PICK UP) TO DURBAN CITY CENTRE PICK UP AND RETURN ALONG SAME ROUTE TO BALLITO BUSINESS PARK.			
12.5	2206LS2206LS00047563 - BALLITO TO EMPANGENI FROM BALLITO BUSINESS PARK TAXI RANK, M4 NORTH, DIRECT TO TAWA ROAD, R34, TO "A" TAXI RANK DROPPING OFF ONLY AND RETURN EMPTY TO BALLITO BUSINESS PARK.			
12.6	2206LS2206LS00	0047564 - BALLITO TO DRIEFONTEIN		
		BUSINESS PARK TAXI RANK, PICK UP,SHAKASKRAAL TA> O BALLITO BUSINESS PARK TAXI RANK.	KI RANK TO	DRIEFONTEIN (DROP OFF AND PICK UP) AND RETURN ALONG
12.7	FROM BALLITO	0047565 - BALLITO TO GLENDALE BUSINESS PARK,PICKING UP AND DROPPING OFF ALONG S SAME ROUTE TO BALLITO BUSINESS PARK PICKING UP		ASHEAD, UMHLALI, BHIDAKHONA PRIMARY, GLENDALE SAPS AND NG OFF ALONG THE ROAD.

		transport Department: Transport Province of KwaZulu-Natal		GAZETTE LGKZNG46-2023-FEB REGION: ALL
1)	Application Nun	nber: APP0150044	2)	Gazette Number: LGKZNG46-2023-FEB
3)	Applicant: J PIL ID NO. 58021757 Association: DC		4)	Applicant Address: 1 SIMBITHI DRIVE BALLITO 4420
5)	Existing Licence ID NO. NOT APF	e Holder: NOT APPLICABLE PLICABLE	6)	Existing Licence Holder Address: NOT APPLICABLE
7)	Type of applicat	tion: NEW OPERATING LICENCE	8)	Operating Licence Number: NOTAVAILABLE
9)	Vehicle Type: M	IINIBUS	10)	1 X 15 (SEATED) + 0 (STANDING)
11)	Region: ILEMBE			
12.1	.1 2100JU2206LS10047557 - SHAKASKRAAL - TONGAAT BALLITO VIA SHAKASKRAAL TO TONGAAT FROM BALLITO BUSINESS PARK TAXI RANK (PICK UP PASSENGERS) JOIN R102 SHAKASKRAAL (PICKING UP AND DROPPING OFF) UMHLALI,SHAKAHEAD,COMPENSATION AND FRASERS AND DROPPING OFF IN TOWN CENTRE AT TONGAAT TAXI RANK AND RETURN ALONG SAME ROUTE TO FRASERS,SHAKASHEAD,COMPENSATION ,UMHLALI, SHAKASKRAAL AND FINALLY TO BALLITO BUSINESS PARK TAXI RANK.			
12.2	FROM BALLITO OCEAN DRIVE, S TOWNSHIP, GLE	SHEFFIELD DRIVE, MR474, N2 TO SHAKA'S HEAD, R102, UN	/IHLALI VILLA	LIITO DRIVE, COMPENSATION BEACH ROAD, DOLPHIN CRESCENT, IGE,R102 TO SHAKA KRAAL, NKOBONGO 2 TO STANGER TOWN CENTRE AND RETURN ALONG SAME ROUTE
12.3	FROM BALLITO BALLITO DRIVE,			AN DRIVE, DOLPHIN CRESCENT, COMPENSATION BEACH ROAD, N HIGHWAY TO TONGAAT TOWN CENTRE FOR DROP OFF AND
12.4	FROM BALLITO	0047561 - BALLITO TO DURBAN BUSINESS PARK TAXI RANK,PICK UP,ALONG M4 SOUTH O BALLITO BUSINESS PARK.	,ZIMBALI (PI	CK UP) TO DURBAN CITY CENTRE PICK UP AND RETURN ALONG
12.5			VA ROAD,R3	4, TO "A" TAXI RANK DROPPING OFF ONLY AND RETURN EMPTY TO
12.6	2206LS2206LS00	0047564 - BALLITO TO DRIEFONTEIN		
		BUSINESS PARK TAXI RANK, PICK UP,SHAKASKRAAL TA O BALLITO BUSINESS PARK TAXI RANK.	XI RANK TO	DRIEFONTEIN (DROP OFF AND PICK UP) AND RETURN ALONG
12.7	FROM BALLITO	0047565 - BALLITO TO GLENDALE BUSINESS PARK,PICKING UP AND DROPPING OFF ALON S SAME ROUTE TO BALLITO BUSINESS PARK PICKING UI		ASHEAD, UMHLALI, BHIDAKHONA PRIMARY, GLENDALE SAPS AND NG OFF ALONG THE ROAD.

	Dep Trar	ansport artment: hsport vince of KwaZulu-Natal		GAZETTE LGKZNG46-2023-FEB REGION: ALL
1)	Application Number: A	APP0150089	2)	Gazette Number: LGKZNG46-2023-FEB
3)	Applicant: CN ZONDO ID NO. 5212190463089		4)	Applicant Address: C 777 INANDA NEWTOWN MSHADO RD
5)	Existing Licence Hold ID NO. 4310285298088		6)	4309 Existing Licence Holder Address: 5035 MAGALELA PLACE LAMONTVILLE, DURBAN KWAZULU NATAL KWA-ZULU NATAL 4027
7)	Type of application: D LICENCE	ECEASED TRANSFER AND NEW OPERATING	8)	Operating Licence Number: LGKZN1403001606
9)	Vehicle Type: MINIBUS		10)	1 X 9-16 (SEATED) + 0 (STANDING)
11)	Region: GREATER NO			
12.1	FROM APPROVED RAN ON-RAMP M4 SOUTH, L ON-RAMP M4 SOUTH T	O DURBAN, RIGHT ORDINANCE ROAD, BECOMING LE E EDWARD STREET TAXI RANK AND RETURN, LEFT F	USE RO	TO AN AD, LEFT TANNAGER WAY, LAGOON DRIVE, LIGHTHOUSE ROAD STREET, RIGHT WARWICK AVENUE, RIGHT ALICE STREET, RIGHT REET, RIGHT OLD FORT ROAD, LEFT M4, HENCE ALONG THE SAME
12.2	2206LS2206LS00054210) - WATERLOO TO DURBAN		
	TO ROAD M27, M24 OFI		RIGHT II	DAD, STIFANOT ROAD 20214, PYTHON ROAD, WOODPECKER ROAD NTO ORDINANCE ROAD, INTO LEOPOLD STREET, RIGHT INTO AXI RANK.
		AXI RANK MDENI ROAD, CROCODILE ROAD TO ROAD OAD 2028, CROCODILE ROAD, PLUM STREET 20108, (LOVISA ROAD, ROAD 20214, STIFANOT ROAD, ROAD 20114, LILLY TO M4 OFF – RAMP SOUTH ALONG M4 TO -
	UMHLANGA ROCKS OF ROAD M4 SOUTH.	F-RAMP LEFT UMHLANGA ROCKS DRIVE, BECOMING	LIGHTH	IOUSE ROAD, TANNAGER WAY, LAGOON DRIVE, LIGHTHOUSE
	SECOND ALTERNATIVE	Ξ.		
	AVENUE, RIGHT LINK R		M4 INTO	JE, AND TURN AROUND AT THE TAXI RANK ON ARMSTRONG) STANGER STREET, RIGHT ORDINANCE ROAD, INTO LEOPOLD)ET, LEFT INTO PRINCE ALFRED STREET TAXI RANK.
	RETURN ROUTE.			
		D STREET, LEFT INTO FIELD STREET, RIGHT INTO OL IVES SET OUT ABOVE IN REVERSE.	D FORT	ROAD, LEFT INTO STANGER STREET INTO M4 AND PROCEED
12.3	2206LS2206LS00054211	I - WATERLOO TO VERULAM		
	RÓAD TO M27 ALONG M (B). FROM APPROVED	M27 TO THE TAXI RANK IN IRELAND STREET AND RET	FURN AL ROAD 20	250, ROAD 2026, LOVISA ROAD, 2028, CROCODILE ROAD, PLUM
	FIRST ALTERNATIVE			
		UTES AS SET OUT IN PARAGRAPHS (A) AND (B) ALON) STREET TAXI RANK AND RETURN ALONG THE SAM		TO LOTUS ROAD, TEMPLE VALLEY, GARLAND STREET, MOSS E.
	SECOND ALTERNATIVE	E		
		ROCEED TO SOUTH RIDGE, WATERLOO MPA WAYBR	IDGE, M	27 TO WATERLOO.
12.4		2 - WATERLOO TO PHOENIX PLAZA		
	ROAD TO M27 TO M4 O			ER ROAD, STIFANAT ROAD 20214, PYTHON ROAD, WOODPECKER Y, PROCEED ALONG PHOENIX HIGHWAY TO PHOENIX PLAZA TAXI
	20113, LEMON ROAD 20		4 ON RA	6, LOVISA ROAD 20214, STIFANAT ROAD, ROAD 20114, LILLY ROAD MP SOUTH TO R79, OTTAWA R102 TO PHOENIX HIGHWAY, ITE.
12.5	2206LS2206LS00054213	3 - PIESANG TO KWAMASHU STATION		
	FROM RANK ON ROAD 108466 (NEW ROAD) LEFT INTO ITHENDELE DRIVE INTO NYALA ROAD, LEFT INTO SIBISI ROAD, RIGHT BHEJANE ROAD, RIGHT MALANDELA ROAD TO RANK AND RETURN ALONG THE SAME ROUTE.			



transport

Department: Transport **Province of KwaZulu-Natal**

GAZETTE LGKZNG46-2023-FEB

REGION: ALL

12.6 2206LS2206LS00054214 - PIESANG TO DURBAN

FROM RANK ROAD 108466 (NEW ROAD) LEFT DALMENY ROAD, LEFT NTUZUMA ACCESS ROAD BECOMING ROAD 102 UMNGENI ROAD, SOLDIERS WAY TO SOLDIERS WAY TAXI RANK, RIGHT INTO FIELD STREET, LEFT INTO LEOPOLD STREET TO CENTENARY ROAD RANK.

FROM RANK ROAD 108466 (NEW ROAD), LEFT DALMENY ROAD, LEFT NTUZUMA ACCESS ROAD RIGHT BECOMING R102, M25, RIGHT ALONG N2 TO N2 OFF RAMP WITH INANDA ROAD, LEFT M21 INANDA ROAD THROUGH SPRINGFIELD PARK, RIGHT NORTH COAST ROAD, BECOMING UMNGENI ROAD, RIGHT LEOPOLD STREET WARWICK AVENUE TO CENTENARY ROAD TAXI RANK. (NO PICKING UP OF PASSENGERS ALONG UMNGENI ROAD).

FROM RANK ROAD 108466 (NEW ROAD), LEFT DALMENY ROAD LEFT NTUZUMA ACCESS ROAD BECOMING ROAD 102 M25, RIGHT N2 ALONG N2 TO ITS OFF RAMPWITH M21 AND UMNGENI LEFT M19, INTO UMNGENI M19 CONNAUGHT BRIDGE, UMNGENI ROAD SOLDIERS WAY TAXI RANK, RIGHT INTO FIELD STREET, LEFT INTO LEOPOLD STREET, WARWICK AVENUE TO CENTENARY ROAD TAXI RANK.(NO PICKING UP OF PASSENGERS ALONG UMNGENI ROAD).

		transport Department: Transport Province of KwaZulu-Natal		GAZETTE LGKZNG46-2023-FEB REGION: ALL		
1)	Application Nun	nber: APP0150108	2)	Gazette Number: LGKZNG46-2023-FEB		
3)	Applicant: SW F ID NO. 82103056	RADEBE	4)	Applicant Address: Q3 UMDLEBE ROAD UMLAZI TOWNSHIP 4066		
5)	Existing Licence ID NO. NOT APP	e Holder: NOT APPLICABLE PLICABLE	6)	Existing Licence Holder Address: NOT APPLICABLE		
7)	Type of applicat	tion: NEW OPERATING LICENCE	8)	Operating Licence Number: NOTAVAILABLE		
9)	Vehicle Type: M		10)	1 X 15 (SEATED) + 0 (STANDING)		
11)	Region: UGU-O	GWINI				
12.1	22064C21004R1	0049099 - MTWALUME TO DURBAN METRO				
	MOORE ROAD C	DFF-RAMP, RIGHT INTO WARWICK AVENUE, LEFT INTO E DAD AND WARWICK AVENUE AND RETURN AS PER 1.1.	ETNA LANE A	NG THE N2, INTO M4 (ALBERT LUTHULI FREEWAY), LEFT INTO IND PROCEED TO AN APPROVED TAXI RANK AT THE CORNER OF		
	STREET, RIGHT			NGATE ROAD, LEFT INTO WARWICK AVENUE, RIGHT INTO ALICE UTHULI FREEWAY) ALONG THE M4, INTO THE M2 AND PROCEED		
12.2	22064C2100HE0	0049100 - MTWALUME TO PORT SHEPSTONE				
	FROM MTWALUME TAXI RANK, ALONG ISIPOFU ROAD TO OLD MAIN ROAD (PORT SHEPSTONE AND HIBBERDENE) LEFT INTO HIBBERDENE SPAR TAXI RANK (DROP AND PICK UP) LEFT INTO PORT SHEPSTONE OLD MAIN ROAD, TURN RIGHT INTO BAISLY STREET, RIGHT INTO CONNOR STREET, LEFT INTO REVNOLD STREET, LEFT INTO NELSON MANDELA AVENUE, RIGHT INTO PORT SHEPSTONE TAXI RANK. OR					
	ALONG MAIN RO	DAD, RIGHT INTO ANGLICAN CHURCH ROAD, LEFT INTO	NELSON MA	NDELA AVENUE, RIGHT INTO PORT SHEPSTONE TAXI RANK.		
			ID RETURN II	NTO PORT SHEPSTONE TAXI RANK ALONG THE SAME ROUTE.		
				EN STREET LEFT INTO DURBAN OLD MAIN ROAD TO HIBBERDENE AT TURTON INTO MTWALUME TAXI RANK.		
	LEFT INTO ISIPO	OFU ROAD TO MABHELENI SHAYA MOYA TAXI RANK, DR	OP AND PICI	K UP, AND RETURN TO MTWALUME TAXI RANK.		
		, LEFT INTO CONNOR STREET ALONG RIGHT INTO REYI		GHT INTO PORT SHEPSTONE OLD MAIN ROAD, RIGHT INTO TINTO PORT SHEPSTONE TAXI RANK AND RETURN ALONG SAME		
12.3	22064C22063U0	0047688 - 1.7 FROM MTWALUME TAXI RANK TO UMZUME	BE			
	STORE PICK AN			T TURN MSWILILI D946, ALONG RETURN FROM KWAHLONGWA INTO ETSHENI D950 PICK AND DROP ALONG KWAHLONGWA		
	ALONG KWAHLO	DNGWA TRIBAL AUTHORITY ROAD RIGHT TURN INTO PO D CONNOR STREET ALONG RIGHT TURN TO REYNOLD S		ONE OLD MAIN ROAD RIGHT TURN INTO BAISLY STREET ALONG NG LEFT TURN TO PORT SHEPSTONE TAXI RANK.		
		ROUTES AS ABOVE. ALL LOCAL ROUTES DROP AND PIC	CK UPS.			
12.4		0047687 - MTWALUME TO HIBBERDENE				
		JME TAXI RANK TO HIBBERDENE LEFT TURN INTO UMZI /AY ALONG LEFT TURN INTO HIBBERDENE SPAR TAXI R		AIN ROAD, RIGHT TURN INTO MTWALUME STATION 79 RIGHT TURN		
12.5	_	0049101 - MTWALUME TO UMZINTO				
	INTO IFAFA BEA ALONG R104 WE OR	.CH, NO R84 (DROP AND PICK UP) AND RETURN TO N2 F EST, RIGHT INTO UMZINTO AND PROCEED TO UMZINTO	REEWAY, AL TAXI RANK.	T INTO MTWALUME STATION, NO 79, LEFT INTO N2 FREEWAY, LEFT ONG N2, LEFT INTO PARK RYNIE AND PROCEED TO UMZINTO		
		ME TAXI RANK LEFT INTO AND ALONG UMZINTO OLD M/ ROAD AND PROCEED RIGHT INTO UMZINTO TAXI RANK.		EFT INTO ESPERANZA MAIN ROAD TO UMZINTO, RIGHT INTO		
	PROCEED ALON	IG THE SAME ROUTE TO UMZINTO.	RGH HOSPIT	FAL, RIGHT TURN INTO SCOTTBURGH TAXI RANK, DROP OFF, AND		
	INTO N2 FREEW ROAD ALONG IS	DAD, R104 FROM UMZINTO, LEFT INTO PARK RYNIE ROA		TO N2 FREEWAY, LEFT INTO IFAFA BEACH, R84 DROP AND RETURN IDE OF MTWALUME R79 LEFT INTO PORT SHESPTONE OLD MAIN		
		TAXI RANK ALONG MAIN ROAD RIGHT TURN INTO HIBB	OR FROM UMZINTO TAXI RANK ALONG MAIN ROAD RIGHT TURN INTO HIBBERDENE OLD MAIN RIGHT INTO MTWALUME TAXI RANK.			

		transport Department: Transport Province of KwaZulu-Nata	1	GAZETTE LGKZNG46-2023-FEB REGION: ALL
12.6	2206LS22066V10	0047685 - MTWALUME TO UMZINTO		
	IFAFA BEACH N UMZINTO, RIGH		RIGHT TURN INTO MTWALUME STATION NO.79,LE FREEWAY ALONG LEFT TURN INTO PARK RYNIE I URN INTO UMZINTO TAXI RANK.	
	-OR-			
	RIGHT INTO UM SCOTTBURGH H	ZINTO MAIN ROAD ALONG RIGHT TUR	NTO OLD MAIN ROAD ALONG LEFT TURN INTO ES N INTO UMZINTO TAXI RANK OR RIGHT TURN INT IRGH HOSPITAL RIGHT TURN INTO SCOTTBURGH O UMZINTO TAXI RANK.	O PARK RYNIE OLD MAIN ROAD ALONG
	BACK INTO N2 F	DAD UMZINTO LEFT TURN INTO PARK	RYNIE ROAD RIGHT TURN INTO N2 FREEWAY ALC RIGHT TURN ALONG MTWALUME 79 LEFT TURN I	
	-OR-			
	RETURN FROM RANK.	UMZINTO TAXI RANK ALONG MAIN RC	AD RIGHT TURN INTO HIBBERDENE OLD MAIN RC	DAD ALONG RIGHT TURNS MTWALUME TAXI
12.7	2206LS22067A10	047684 - MTWALUME TO PORT SHEP	STONE	
	DROP AND PICK	UP THEN TURN LEFT INTO PORT SHI LEFT TURN INTO REYNOLD STREET	ROAD PORT SHEPSTONE AND HIBBERDENE TURN EPSTONE OLD MAIN ROAD ALONG RIGHT TURN IN ALONG LEFT TURN INTO NELSON MANDELA AVEN	TO BAISLY STREET RIGHT TURN INTO CONNOR
	-OR-			
			N CHURCH ROAD ALONG LEFT TURN INTO NELSC I ROAD INTO FACTORIES DROP AND PICK BACK I	

		transport Department: Transport Province of KwaZulu-Natal		GAZETTE LGKZNG46-2023-FEB REGION: ALL
1)	Application Nun	nber: APP0150058	2)	Gazette Number: LGKZNG46-2023-FEB
3)	Applicant: MT D ID NO. 72042453 Association: NC	359089	4)	Applicant Address: P759 SECTION7 MADADENI 2951
5)	Existing Licence ID NO. NOT APP	B Holder: NOT APPLICABLE PLICABLE	6)	Existing Licence Holder Address: NOT APPLICABLE
7)	Type of applicat	ion: NEW OPERATING LICENCE	8)	Operating Licence Number: NOTAVAILABLE
9)	Vehicle Type: O		10)	1 X 6 (SEATED) + 0 (STANDING)
11)	Region: AMAJU	ВА		
12.1	HOUSE P759 SE STARTING FROI AND TURN RIGH LEFT TO F322 S PICK UP 1 LEAR THEN TURN LEF LEARNER, DRIV STREET AND TL LEARNERS, DRI JOIN ALBERT W MA1 ROAD AND SETS OF ROBO YORK ROAD AN STRAIGHT AND	IT LOCAL STREET AND TURN RIGHT SECTION 6 MAD ECTION 6 MADADENI TO PICK UP 1 LEARNER, DRIVE NER, DRIVE STRAIGHT TURN RIGHT TO LOCAL STRE T DRIVE STRAIGHT TO D SECTION, DRIVE STRAIGHT E STRAIGHT AND TURN RIGHT TO LOCAL STREET TO RIN LEFT TO JOIN MN1 ROAD DRIVE STRAIGHT AND VE STRAIGHT TURN LEFT ON LOCAL STREET TURN ESSELS ROAD TO TOWN, DRIVE STRAIGHT AND CRO DRIVE STRAIGHT TURN RIGHT ON THE ROBOT TO J I AND TURN RIGHT TO JOIN ALLEN STREET, DRIVE D DRIVE STRAIGHT AND TURN RIGHT TO SUTHERLA BEND TO CENTRE STREET AND TURN ON THE DROF	GHT ON LOCAL & ADENI, DRIVE S' STRAIGHT AND EET DRIVE STRAI F AND TURN LEF TURN LEFT LOC RIGHT TO JOIN M DSS N11, DRIVE : OIN ALBERT WE STRAIGHT AND F ND STREET AND PING ZONE AT \$	STREET AND TURN RIGHT TO JOIN MA3 ROAD DRIVE STRAIGHT TRAIGHT AND TURN RIGHT AND DRIVE STRAIGHT THEN TURN TURN LEFT TO LOCAL STREET TO HOUSE F743 MADADENI TO IGHT TO MAIN ROAD AND DRIVE STRAIGHT AND TURN RIGHT T TO LOCAL STREE TO HOUSE D6344 MADADENI TO PICK UP 1 MADADENI TO PICK UP 3 LEARNERS, DRIVE STRAIGHT ON LOCAL AL STREET TO HOUSE B1338 SECTION 2 MADADENI TO PICK UP 3 MA1 ROAD AND DRIVE STRAIGHT TURN RIGHT ON THE ROBOT TO STRAIGHT TURN LEFT ON LOCAL STREET TURN RIGHT TO JOIN SSELS ROAD TO NEWCASTLE TOWN, DRIVE STRAIGHT PASS 2 PASS NEWCASTLE SAPS DRIVE STRAIGHT AND TURN LEFT TO D DRIVE STRAIGHT TURN LEFT TO KIRKLAND STREET DRIVE SURYAVILLE PRIMARY SCHOOL AND DROP 7 LEARNERS. THE SCHOOL GATE AND DROP LEARNERS AT THEIR HOMES.

	transport Department: Transport Province of KwaZulu-Natal		GAZETTE LGKZNG46-2023-FEB REGION: ALL
1)	Application Number: APP0150056	2)	Gazette Number: LGKZNG46-2023-FEB
3)	Applicant: TC NGWENYA ID NO. 8304165614080 Association: NOT AVAILABLE	4)	Applicant Address: F1373 SECTION 6 MADADENI 2951
5)	Existing Licence Holder: NOT APPLICABLE ID NO. NOT APPLICABLE	6)	Existing Licence Holder Address: NOT APPLICABLE
7)	Type of application: NEW OPERATING LICENCE	8)	Operating Licence Number: NOTAVAILABLE
9)	Vehicle Type: OTHER	10)	1 X 9 (SEATED) + 0 (STANDING)
11)	Region: AMAJUBA		
12.1	KZPRERC2901988 - SCHOLARS AND THEIR PERSONAL EFFECTS: HOUSE NO.F1373 STREET MF57, MADADENI SECTION 6 TO WONDERL MADADENI SECTION 6 HOUSE NO.F1373 STREET MF57.I TURN LEFT T AND TAKE 1 CHILD AT HOUSE F1778 ON THE SAME STREET, I THEN RI TO JOIN INKOSI UBHUNGANE ROAD AND TURN LEFT AT THE TRAFFIC MAKE A RIGHT ON ML24 THEN LEFT ON ML23 AT HOUSE L171 I TAKE 1 MANGOSUTHU ROAD, I GO STRAIGHT AT THE 3 WAY STOP I MAKE A L RIGHT TO JOIN ISILO UDINUZULU RD, THE TURN RIGHT ON MF16 HOU STRAIGHT AT THE STOP SIGN I TAKE LEFT TO JOIN INKOSI UBHA SAME STREET AT HOUSE C4607 I TAKE 2 LEFT TO JOIN INKOSI UBHA SAME STREET AT HOUSE C4607 I TAKE 2 CHILDREN AND CARRY ON T JOINING ALLEN STREET THEN TURN LEFT ON PATTERSON STREET AI PRIMARY SCHOOL, GO ON STRAIGHT THEN UNN RIGHT ON BIRD STR STRAIGHT TURN ON LOXTIN STREET THEN ON DRAPER STREET I DAKE HENRIETA STREET I MAKE A LEFT AND DRAPER STREET I DAKE HENRIETA STREET I MAKE A LEFT AND DRAPER STREET I TO SCH	OWARDS STRI EVERSE TO ST CIRCLE, I MAŁ CHILD, REVER LEFT JOINING I ISE F453 I TAK IDELA ROAD, A AMBATHA ROA TOWARDS ASIR ND RIGHT ON J REET AND MAŁ OP OFF 5 CHIL DNDERLAND PI	EET MF58 AT HOUSE F1776, I TAKE 1 CHILD, JUMP ONE HOUSE IREET MF57 AT HOUSE F1722 I TAKE 1 CHILD THEN GO STRAIGHT KE A LEFT ON PRINCE MANGOSUTHU ROAD, GO STRAIGHT AND ISE TO ML24 AT THE STOP SIGN I TAKE A RIGHT BACK TO PRINCE WADIKIZELA ROAD, I GO STRAIGHT AT THE STOP SIGN I TURN E 1 CHILD THE REVERSE REJOIN ISILO UDINUZULU ROAD T HOUSE E8382 I TAKE 2 CHILDREN REJOIN DR. NELSON D, GO STRAIGHT AT THE 3 WAY STOP I MAKE A LEFT ON THE PHEPHE ROAD LEADING TO TOWN, THEN MAKE A LEFT AT ROBOT AYLIFF STREET AND DROP OFF 2 CHILDREN AT BUSY BEE KE A LEFT ON SCOTT STREET JOIN BOUNDARY STREET GO DREN AT LENNIXTON PRIMARY SCHOOL THEN GO STRAIGHT ON

		transport		GAZETTE
-9		Department:		LGKZNG46-2023-FEB
4		Transport Province of KwaZulu-Natal		REGION: ALL
1)	Application Nun	nber: APP0150158	2)	Gazette Number: LGKZNG46-2023-FEB
3)	Applicant: TD M ID NO. 85031455 Association: DC		4)	Applicant Address: 1358 NKOBONGO TOWNSHIP SHAKASKRAAL
				4430
5)	Existing Licence ID NO. NOT APP	e Holder: NOT APPLICABLE PLICABLE	6)	Existing Licence Holder Address: NOT APPLICABLE
7)	Type of applicat	tion: NEW OPERATING LICENCE	8)	Operating Licence Number: NOTAVAILABLE
9)	Vehicle Type: M	IINIBUS	10)	1 X 15 (SEATED) + 0 (STANDING)
11)	Region: ILEMBE	1		
12.1	BALLITO VIA SH FROM BALLITO I UMHLALI,SHAKA		PÍNG OFF IN TOWI	KASKRAAL (PICKING UP AND DROPPING OFF) N CENTRE AT TONGAAT TAXI RANK AND RETURN ALONG SAME FINALLY TO BALLITO BUSINESS PARK TAXI RANK.
12.2	2206LS22027Q10047560 - BALLITO TO STANGER FROM BALLITO BUSINESS PARK TAXI RANK (PICK & DROP), ZIMBALI ENTRANCE, BALIITO DRIVE, COMPENSATION BEACH ROAD, DOLPHIN CRESCENT OCEAN DRIVE, SHEFFIELD DRIVE,MR474,N2 TO SHAKA'S HEAD,R102,UMHLALI VILLAGE,R102 TO SHAKA KRAAL, NKOBONGO TOWNSHIP,GLENDALE,R102 TO ETET TOWNSHIP, SHAVIN'S TRANING STORE, R102 TO STANGER TOWN CENTRE AND RETURN ALONG SAME ROUTE TO BALLITO BUSINESS PARK TAXI RANK.			
12.3	2206LS2206LS00047558 - BALLITO TO TONGAAT FROM BALLITO BUSINESS PARK, NORTH ALONG N2,MR474,SHEFFIELD DRIVE, OCEAN DRIVE, DOLPHIN CRESCENT, COMPENSATION BEACH ROAD, BALLITO DRIVE,M4 SOUTH, ZIMBALI(PICK AND DROP) AND FINALLY ALONG WATSON HIGHWAY TO TONGAAT TOWN CENTRE FOR DROP OFF AND RETURN ALONG THE SAME ROUTE.			
12.4	FROM BALLITO)047561 - BALLITO TO DURBAN BUSINESS PARK TAXI RANK,PICK UP,ALONG M4 S(O BALLITO BUSINESS PARK.	OUTH,ZIMBALI (PIC	K UP) TO DURBAN CITY CENTRE PICK UP AND RETURN ALONG
12.5			O TAWA ROAD,R34	I, TO "A" TAXI RANK DROPPING OFF ONLY AND RETURN EMPTY TO
12.6	2206LS2206LS00	0047564 - BALLITO TO DRIEFONTEIN		
		BUSINESS PARK TAXI RANK, PICK UP,SHAKASKRA O BALLITO BUSINESS PARK TAXI RANK.	AL TAXI RANK TO	DRIEFONTEIN (DROP OFF AND PICK UP) AND RETURN ALONG
12.7	FROM BALLITO	0047565 - BALLITO TO GLENDALE BUSINESS PARK,PICKING UP AND DROPPING OFF \$ SAME ROUTE TO BALLITO BUSINESS PARK PICKI		ASHEAD, UMHLALI, BHIDAKHONA PRIMARY, GLENDALE SAPS AND G OFF ALONG THE ROAD.

		transport Department: Transport Province of KwaZulu-Natal		GAZETTE LGKZNG46-2023-FEB REGION: ALL		
1)	Application Nur	nber: APP0150162	2)	Gazette Number: LGKZNG46-2023-FEB		
3)	Applicant: TD M ID NO. 85031458 Association: DC		4)	Applicant Address: 1358 NKOBONGO TOWNSHIP SHAKASKRAAL 4430		
5)	Existing Licence ID NO. NOT APP	e Holder: NOT APPLICABLE PLICABLE	6)	Existing Licence Holder Address: NOT APPLICABLE		
7)	Type of applicat	tion: NEW OPERATING LICENCE	8)	Operating Licence Number: NOTAVAILABLE		
9)	Vehicle Type: M	IINIBUS	10)	1 X 15 (SEATED) + 0 (STANDING)		
11)	Region: ILEMBE					
12.1	BALLITO VIA SH FROM BALLITO UMHLALI,SHAKA	0047557 - SHAKASKRAAL - TONGAAT IAKASKRAAL TO TONGAAT BUSINESS PARK TAXI RANK (PICK UP PASSENGERS) JO AHEAD,COMPENSATION AND FRASERS AND DROPPING SERS,SHAKASHEAD,COMPENSATION ,UMHLALI, SHAKAS	OFF IN TOW	N CENTRE AT TONGAAT TAXI RANK AND RETURN ALONG SAME		
12.2	FROM BALLITO OCEAN DRIVE, S TOWNSHIP, GLE	2206LS22027Q10047560 - BALLITO TO STANGER FROM BALLITO BUSINESS PARK TAXI RANK (PICK & DROP), ZIMBALI ENTRANCE, BALIITO DRIVE, COMPENSATION BEACH ROAD, DOLPHIN CRESCENT, OCEAN DRIVE, SHEFFIELD DRIVE,MR474,N2 TO SHAKA'S HEAD,R102,UMHLALI VILLAGE,R102 TO SHAKA KRAAL, NKOBONGO TOWNSHIP,GLENDALE,R102 TO ETETE TOWNSHIP, SHAVIN'S TRANING STORE, R102 TO STANGER TOWN CENTRE AND RETURN ALONG SAME ROUTE TO BALLITO BUSINESS PARK TAXI RANK.				
12.3	FROM BALLITO BALLITO DRIVE,	2206LS20047558 - BALLITO TO TONGAAT FROM BALLITO BUSINESS PARK, NORTH ALONG N2,MR474,SHEFFIELD DRIVE, OCEAN DRIVE, DOLPHIN CRESCENT, COMPENSATION BEACH ROAD, BALLITO DRIVE,M4 SOUTH, ZIMBAL(PICK AND DROP) AND FINALLY ALONG WATSON HIGHWAY TO TONGAAT TOWN CENTRE FOR DROP OFF AND RETURN ALONG THE SAME ROUTE.				
12.4	2206LS2206LS00047561 - BALLITO TO DURBAN FROM BALLITO BUSINESS PARK TAXI RANK,PICK UP,ALONG M4 SOUTH,ZIMBALI (PICK UP) TO DURBAN CITY CENTRE PICK UP AND RETURN ALONG SAME ROUTE TO BALLITO BUSINESS PARK.					
12.5	2206LS2206LS00047563 - BALLITO TO EMPANGENI FROM BALLITO BUSINESS PARK TAXI RANK, M4 NORTH, DIRECT TO TAWA ROAD, R34, TO "A" TAXI RANK DROPPING OFF ONLY AND RETURN EMPTY TO BALLITO BUSINESS PARK.					
12.6	2206LS2206LS00	0047564 - BALLITO TO DRIEFONTEIN				
		BUSINESS PARK TAXI RANK, PICK UP,SHAKASKRAAL TA O BALLITO BUSINESS PARK TAXI RANK.	XI RANK TO	DRIEFONTEIN (DROP OFF AND PICK UP) AND RETURN ALONG		
12.7	FROM BALLITO	0047565 - BALLITO TO GLENDALE BUSINESS PARK,PICKING UP AND DROPPING OFF ALON 3 SAME ROUTE TO BALLITO BUSINESS PARK PICKING UF		ASHEAD, UMHLALI, BHIDAKHONA PRIMARY, GLENDALE SAPS AND NG OFF ALONG THE ROAD.		

		transport Department: Transport Province of KwaZulu-Natal		GAZETTE LGKZNG46-2023-FEB REGION: ALL	
1)	Application Nun	1ber: APP0150163	2)	Gazette Number: LGKZNG46-2023-FEB	
3)	Applicant: TD M ID NO. 85031455 Association: DC		4)	Applicant Address: 1358 NKOBONGO TOWNSHIP SHAKASKRAAL 4430	
5)	Existing Licence ID NO. NOT APP	9 Holder: NOT APPLICABLE LICABLE	6)	Existing Licence Holder Address: NOT APPLICABLE	
7)	Type of applicat	ion: NEW OPERATING LICENCE	8)	Operating Licence Number: NOTAVAILABLE	
-,	Vehicle Type: M		10)	1 X 15 (SEATED) + 0 (STANDING)	
,	Region: ILEMBE				
12.1	2100JU2206LS10047557 - SHAKASKRAAL - TONGAAT BALLITO VIA SHAKASKRAAL TO TONGAAT FROM BALLITO BUSINESS PARK TAXI RANK (PICK UP PASSENGERS) JOIN R102 SHAKASKRAAL (PICKING UP AND DROPPING OFF) UMHLALLSHAKAHEAD,COMPENSATION AND FRASERS AND DROPPING OFF IN TOWN CENTRE AT TONGAAT TAXI RANK AND RETURN ALONG SAME ROUTE TO FRASERS,SHAKASHEAD,COMPENSATION, JUMHLALL SHAKASKRAAL AND FINALLY TO BALLITO BUSINESS PARK TAXI RANK.				
12.2	FROM BALLITO E OCEAN DRIVE, S TOWNSHIP, GLEI	2206LS22027Q10047560 - BALLITO TO STANGER FROM BALLITO BUSINESS PARK TAXI RANK (PICK & DROP), ZIMBALI ENTRANCE, BALIITO DRIVE, COMPENSATION BEACH ROAD, DOLPHIN CRESCENT, OCEAN DRIVE, SHEFFIELD DRIVE,MR474,N2 TO SHAKA'S HEAD,R102,UMHLALI VILLAGE,R102 TO SHAKA KRAAL, NKOBONGO TOWNSHIP,GLENDALE,R102 TO ETETE TOWNSHIP, SHAVIN'S TRANING STORE, R102 TO STANGER TOWN CENTRE AND RETURN ALONG SAME ROUTE TO BALLITO BUSINESS PARK TAXI RANK.			
12.3	FROM BALLITO BALLITO DRIVE,	2206LS2206LS00047558 - BALLITO TO TONGAAT FROM BALLITO BUSINESS PARK, NORTH ALONG N2,MR474,SHEFFIELD DRIVE, OCEAN DRIVE, DOLPHIN CRESCENT, COMPENSATION BEACH ROAD, BALLITO DRIVE,M4 SOUTH, ZIMBAL(PICK AND DROP) AND FINALLY ALONG WATSON HIGHWAY TO TONGAAT TOWN CENTRE FOR DROP OFF AND RETURN ALONG THE SAME ROUTE.			
12.4	FROM BALLITO	2206LS2206LS00047561 - BALLITO TO DURBAN FROM BALLITO BUSINESS PARK TAXI RANK,PICK UP,ALONG M4 SOUTH,ZIMBALI (PICK UP) TO DURBAN CITY CENTRE PICK UP AND RETURN ALONG SAME ROUTE TO BALLITO BUSINESS PARK.			
12.5	FROM BALLITO	2206LS2206LS00047563 - BALLITO TO EMPANGENI FROM BALLITO BUSINESS PARK TAXI RANK, M4 NORTH,DIRECT TO TAWA ROAD,R34, TO "A" TAXI RANK DROPPING OFF ONLY AND RETURN EMPTY TO BALLITO BUSINESS PARK.			
12.6	2206LS2206LS00	047564 - BALLITO TO DRIEFONTEIN			
		FROM BALLITO BUSINESS PARK TAXI RANK, PICK UP,SHAKASKRAAL TAXI RANK TO DRIEFONTEIN (DROP OFF AND PICK UP) AND RETURN ALONG SAME ROUTE TO BALLITO BUSINESS PARK TAXI RANK.			
12.7	FROM BALLITO	1047565 - BALLITO TO GLENDALE 3USINESS PARK,PICKING UP AND DROPPING OFF ALON SAME ROUTE TO BALLITO BUSINESS PARK PICKING UI		ASHEAD, UMHLALI, BHIDAKHONA PRIMARY, GLENDALE SAPS AND IG OFF ALONG THE ROAD.	

		transport Department: Transport		GAZETTE LGKZNG46-2023-FEB REGION: ALL		
	Stating Stat	Province of KwaZulu-Natal				
1)	Application Nur	nber: APP0150164	2)	Gazette Number: LGKZNG46-2023-FEB		
3)	Applicant: TD M ID NO. 85031455 Association: DC		4)	Applicant Address: 1358 NKOBONGO TOWNSHIP SHAKASKRAAL 4430		
5)	Existing Licence ID NO. NOT APP	e Holder: NOT APPLICABLE PLICABLE	6)	Existing Licence Holder Address: NOT APPLICABLE		
7)	Type of applicat	tion: NEW OPERATING LICENCE	8)	Operating Licence Number: NOTAVAILABLE		
9)	Vehicle Type: M	IINIBUS	10)	1 X 15 (SEATED) + 0 (STANDING)		
11)	Region: ILEMBE	1				
12.1	BALLITO VIA SH FROM BALLITO UMHLALI,SHAKA	0047557 - SHAKASKRAAL - TONGAAT IAKASKRAAL TO TONGAAT BUSINESS PARK TAXI RANK (PICK UP PASSENGERS) . AHEAD, COMPENSATION AND FRASERS AND DROPPIN SERS, SHAKASHEAD, COMPENSATION ,UMHLALI, SHAK	G OFF IN TOW	N CENTRE AT TONGAAT TAXI RANK AND RETURN ALONG SAME		
12.2	FROM BALLITO OCEAN DRIVE, S TOWNSHIP, GLE	2206LS22027Q10047560 - BALLITO TO STANGER FROM BALLITO BUSINESS PARK TAXI RANK (PICK & DROP), ZIMBALI ENTRANCE, BALIITO DRIVE, COMPENSATION BEACH ROAD, DOLPHIN CRESCENT, OCEAN DRIVE, SHEFFIELD DRIVE,MR474,N2 TO SHAKA'S HEAD,R102,UMHLALI VILLAGE,R102 TO SHAKA KRAAL, NKOBONGO TOWNSHIP,GLENDALE,R102 TO ETET TOWNSHIP, SHAVIN'S TRANING STORE, R102 TO STANGER TOWN CENTRE AND RETURN ALONG SAME ROUTE TO BALLITO BUSINESS PARK TAXI RANK.				
12.3	FROM BALLITO BALLITO DRIVE,	2206LS2206LS00047558 - BALLITO TO TONGAAT FROM BALLITO BUSINESS PARK, NORTH ALONG N2,MR474,SHEFFIELD DRIVE, OCEAN DRIVE, DOLPHIN CRESCENT, COMPENSATION BEACH ROAD, BALLITO DRIVE,M4 SOUTH, ZIMBALI(PICK AND DROP) AND FINALLY ALONG WATSON HIGHWAY TO TONGAAT TOWN CENTRE FOR DROP OFF AND RETURN ALONG THE SAME ROUTE.				
12.4	FROM BALLITO	2206LS2206LS00047561 - BALLITO TO DURBAN FROM BALLITO BUSINESS PARK TAXI RANK,PICK UP,ALONG M4 SOUTH,ZIMBALI (PICK UP) TO DURBAN CITY CENTRE PICK UP AND RETURN ALONG SAME ROUTE TO BALLITO BUSINESS PARK.				
12.5	FROM BALLITO	2206LS2206LS00047563 - BALLITO TO EMPANGENI FROM BALLITO BUSINESS PARK TAXI RANK, M4 NORTH, DIRECT TO TAWA ROAD, R34, TO "A" TAXI RANK DROPPING OFF ONLY AND RETURN EMPTY TO BALLITO BUSINESS PARK.				
12.6	2206LS2206LS00	0047564 - BALLITO TO DRIEFONTEIN				
		BUSINESS PARK TAXI RANK, PICK UP,SHAKASKRAAL O BALLITO BUSINESS PARK TAXI RANK.	TAXI RANK TO	DRIEFONTEIN (DROP OFF AND PICK UP) AND RETURN ALONG		
12.7	FROM BALLITO	0047565 - BALLITO TO GLENDALE BUSINESS PARK,PICKING UP AND DROPPING OFF ALC 3 SAME ROUTE TO BALLITO BUSINESS PARK PICKING		ASHEAD, UMHLALI, BHIDAKHONA PRIMARY, GLENDALE SAPS AND IG OFF ALONG THE ROAD.		

		transport Department: Transport Province of KwaZulu-Natal		GAZETTE LGKZNG46-2023-FEB REGION: ALL	
1)	Application Nun	nber: APP0150169	2)	Gazette Number: LGKZNG46-2023-FEB	
3)	Applicant: V SH ID NO. 80080702 Association: DC		4)	Applicant Address: P.O. BOX158 SHAKASKRAAL 4430	
5)	Existing Licence ID NO. NOT APF	e Holder: NOT APPLICABLE PLICABLE	6)	Existing Licence Holder Address: NOT APPLICABLE	
7)	Type of applicat	ion: NEW OPERATING LICENCE	8)	Operating Licence Number: NOTAVAILABLE	
9)	Vehicle Type: M	INIBUS	10)	1 X 15 (SEATED) + 0 (STANDING)	
11)	Region: ILEMBE				
12.1	2100JU2206LS10047557 - SHAKASKRAAL - TONGAAT BALLITO VIA SHAKASKRAAL TO TONGAAT FROM BALLITO BUSINESS PARK TAXI RANK (PICK UP PASSENGERS) JOIN R102 SHAKASKRAAL (PICKING UP AND DROPPING OFF) UMHLALI,SHAKAHEAD,COMPENSATION AND FRASERS AND DROPPING OFF IN TOWN CENTRE AT TONGAAT TAXI RANK AND RETURN ALONG SAME ROUTE TO FRASERS.SHAKASHEAD.COMPENSATION. UMHLALI. SHAKASKRAAL AND FINALLY TO BALLITO BUSINESS PARK TAXI RANK.				
12.2	2206LS22027Q10047560 - BALLITO TO STANGER FROM BALLITO BUSINESS PARK TAXI RANK (PICK & DROP), ZIMBALI ENTRANCE, BALIITO DRIVE, COMPENSATION BEACH ROAD, DOLPHIN CRESCENT, OCEAN DRIVE, SHEFFIELD DRIVE,MR474,N2 TO SHAKA'S HEAD,R102,UMHLALI VILLAGE,R102 TO SHAKA KRAAL, NKOBONGO TOWNSHIP,GLENDALE,R102 TO ETETE TOWNSHIP, SHAVIN'S TRANING STORE, R102 TO STANGER TOWN CENTRE AND RETURN ALONG SAME ROUTE TO BALLITO BUSINESS PARK TAXI RANK.				
12.3	2206LS2206LS00047558 - BALLITO TO TONGAAT FROM BALLITO BUSINESS PARK, NORTH ALONG N2,MR474,SHEFFIELD DRIVE, OCEAN DRIVE, DOLPHIN CRESCENT, COMPENSATION BEACH ROAD, BALLITO DRIVE,M4 SOUTH, ZIMBALI(PICK AND DROP) AND FINALLY ALONG WATSON HIGHWAY TO TONGAAT TOWN CENTRE FOR DROP OFF AND RETURN ALONG THE SAME ROUTE.				
12.4	2206LS2206LS00047561 - BALLITO TO DURBAN FROM BALLITO BUSINESS PARK TAXI RANK,PICK UP,ALONG M4 SOUTH,ZIMBALI (PICK UP) TO DURBAN CITY CENTRE PICK UP AND RETURN ALONG SAME ROUTE TO BALLITO BUSINESS PARK.				
12.5	2206LS2206LS00047563 - BALLITO TO EMPANGENI FROM BALLITO BUSINESS PARK TAXI RANK, M4 NORTH, DIRECT TO TAWA ROAD, R34, TO "A" TAXI RANK DROPPING OFF ONLY AND RETURN EMPTY TO BALLITO BUSINESS PARK.				
12.6	2206LS2206LS00	0047564 - BALLITO TO DRIEFONTEIN			
	FROM BALLITO BUSINESS PARK TAXI RANK, PICK UP, SHAKASKRAAL TAXI RANK TO DRIEFONTEIN (DROP OFF AND PICK UP) AND RETURN ALONG SAME ROUTE TO BALLITO BUSINESS PARK TAXI RANK.				
12.7	FROM BALLITO	0047565 - BALLITO TO GLENDALE BUSINESS PARK,PICKING UP AND DROPPING OFF ALON(SAME ROUTE TO BALLITO BUSINESS PARK PICKING UP		ASHEAD, UMHLALI, BHIDAKHONA PRIMARY, GLENDALE SAPS AND NG OFF ALONG THE ROAD.	

		transport Department: Transport Province of KwaZulu-Natal		GAZETTE LGKZNG46-2023-FEB REGION: ALL		
1)	Application Nur	nber: APP0150170	2)	Gazette Number: LGKZNG46-2023-FEB		
3)	Applicant: V SH ID NO. 80080702 Association: DC		4)	Applicant Address: P.O. BOX158 SHAKASKRAAL 4430		
5)	Existing Licence ID NO. NOT APP	e Holder: NOT APPLICABLE PLICABLE	6)	Existing Licence Holder Address: NOT APPLICABLE		
7)	Type of applicat	tion: NEW OPERATING LICENCE	8)	Operating Licence Number: NOTAVAILABLE		
9)	Vehicle Type: M	IINIBUS	10)	1 X 15 (SEATED) + 0 (STANDING)		
11)	Region: ILEMBE	<u>-</u>				
12.1	2100JU2206LS10047557 - SHAKASKRAAL - TONGAAT BALLITO VIA SHAKASKRAAL TO TONGAAT FROM BALLITO BUSINESS PARK TAXI RANK (PICK UP PASSENGERS) JOIN R102 SHAKASKRAAL (PICKING UP AND DROPPING OFF) UMHLALI,SHAKAHEAD,COMPENSATION AND FRASERS AND DROPPING OFF IN TOWN CENTRE AT TONGAAT TAXI RANK AND RETURN ALONG SAME ROUTE TO FRASERS,SHAKASHEAD,COMPENSATION, JUMHLALI, SHAKASKRAAL AND FINALLY TO BALLITO BUSINESS PARK TAXI RANK.					
12.2	FROM BALLITO OCEAN DRIVE, S TOWNSHIP, GLE	2206LS22027Q10047560 - BALLITO TO STANGER FROM BALLITO BUSINESS PARK TAXI RANK (PICK & DROP), ZIMBALI ENTRANCE, BALIITO DRIVE, COMPENSATION BEACH ROAD, DOLPHIN CRESCENT, OCEAN DRIVE, SHEFFIELD DRIVE,MR474,N2 TO SHAKA'S HEAD,R102,UMHLALI VILLAGE,R102 TO SHAKA KRAAL, NKOBONGO TOWNSHIP,GLENDALE,R102 TO ETEET TOWNSHIP, SHAVIN'S TRANING STORE, R102 TO STANGER TOWN CENTRE AND RETURN ALONG SAME ROUTE TO BALLITO BUSINESS PARK TAXI RANK.				
12.3	FROM BALLITO BALLITO DRIVE,	2206LS2206LS00047558 - BALLITO TO TONGAAT FROM BALLITO BUSINESS PARK, NORTH ALONG N2,MR474,SHEFFIELD DRIVE, OCEAN DRIVE, DOLPHIN CRESCENT, COMPENSATION BEACH ROAD, BALLITO DRIVE,MA SOUTH, ZIMBALI(PICK AND DROP) AND FINALLY ALONG WATSON HIGHWAY TO TONGAAT TOWN CENTRE FOR DROP OFF AND RETURN ALONG THE SAME ROUTE.				
12.4	FROM BALLITO	2206LS2206LS00047561 - BALLITO TO DURBAN FROM BALLITO BUSINESS PARK TAXI RANK,PICK UP,ALONG M4 SOUTH,ZIMBALI (PICK UP) TO DURBAN CITY CENTRE PICK UP AND RETURN ALONG SAME ROUTE TO BALLITO BUSINESS PARK.				
12.5	FROM BALLITO	2206LS2206LS00047563 - BALLITO TO EMPANGENI FROM BALLITO BUSINESS PARK TAXI RANK, M4 NORTH, DIRECT TO TAWA ROAD, R34, TO "A" TAXI RANK DROPPING OFF ONLY AND RETURN EMPTY TO BALLITO BUSINESS PARK.				
12.6	2206LS2206LS0	0047564 - BALLITO TO DRIEFONTEIN				
		BUSINESS PARK TAXI RANK, PICK UP,SHAKASKRAAL TA O BALLITO BUSINESS PARK TAXI RANK.	XI RANK TO	DRIEFONTEIN (DROP OFF AND PICK UP) AND RETURN ALONG		
12.7	FROM BALLITO	0047565 - BALLITO TO GLENDALE BUSINESS PARK,PICKING UP AND DROPPING OFF ALON 3 SAME ROUTE TO BALLITO BUSINESS PARK PICKING UF	ig N2, Shak P & Droppii	ASHEAD, UMHLALI, BHIDAKHONA PRIMARY, GLENDALE SAPS AND NG OFF ALONG THE ROAD.		

		transport Department: Transport Province of KwaZulu-Natal		GAZETTE LGKZNG46-2023-FEB REGION: ALL	
1)	Application Nun	nber: APP0150172	2)	Gazette Number: LGKZNG46-2023-FEB	
3)	Applicant: MH K ID NO. 86080404 Association: DC		4)	Applicant Address: P O BOX 4161 STANGER 4450	
5)	Existing Licence ID NO. NOT APF	e Holder: NOT APPLICABLE PLICABLE	6)	Existing Licence Holder Address: NOT APPLICABLE	
7)	Type of applicat	ion: NEW OPERATING LICENCE	8)	Operating Licence Number: NOTAVAILABLE	
9)	Vehicle Type: M	INIBUS	10)	1 X 15 (SEATED) + 0 (STANDING)	
11)	Region: ILEMBE				
12.1	2100JU2206LS10047557 - SHAKASKRAAL - TONGAAT BALLITO VIA SHAKASKRAAL TO TONGAAT FROM BALLITO BUSINESS PARK TAXI RANK (PICK UP PASSENGERS) JOIN R102 SHAKASKRAAL (PICKING UP AND DROPPING OFF) UMHLALI,SHAKAHEAD,COMPENSATION AND FRASERS AND DROPPING OFF IN TOWN CENTRE AT TONGAAT TAXI RANK AND RETURN ALONG SAME ROUTE TO FRASERS, SHAKASHEAD,COMPENSATION, UMHLALI, SHAKASKRAAL AND FINALLY TO BALLITO BUSINESS PARK TAXI RANK.				
12.2	FROM BALLITO I OCEAN DRIVE, S TOWNSHIP, GLE	2206LS22027Q10047560 - BALLITO TO STANGER FROM BALLITO BUSINESS PARK TAXI RANK (PICK & DROP), ZIMBALI ENTRANCE, BALIITO DRIVE, COMPENSATION BEACH ROAD, DOLPHIN CRESCENT, OCEAN DRIVE, SHEFFIELD DRIVE,MR474,N2 TO SHAKA'S HEAD,R102,UMHLALI VILLAGE,R102 TO SHAKA KRAAL, NKOBONGO TOWNSHIP,GLENDALE,R102 TO ETEET TOWNSHIP, SHAVIN'S TRANING STORE, R102 TO STANGER TOWN CENTRE AND RETURN ALONG SAME ROUTE TO BALLITO BUSINESS PARK TAXI RANK.			
12.3	FROM BALLITO I BALLITO DRIVE,	2206LS20047558 - BALLITO TO TONGAAT FROM BALLITO BUSINESS PARK, NORTH ALONG N2,MR474,SHEFFIELD DRIVE, OCEAN DRIVE, DOLPHIN CRESCENT, COMPENSATION BEACH ROAD, BALLITO DRIVE,M4 SOUTH, ZIMBALI(PICK AND DROP) AND FINALLY ALONG WATSON HIGHWAY TO TONGAAT TOWN CENTRE FOR DROP OFF AND RETURN ALONG THE SAME ROUTE.			
12.4	2206LS2206LS00047561 - BALLITO TO DURBAN FROM BALLITO BUSINESS PARK TAXI RANK,PICK UP,ALONG M4 SOUTH,ZIMBALI (PICK UP) TO DURBAN CITY CENTRE PICK UP AND RETURN ALONG SAME ROUTE TO BALLITO BUSINESS PARK.				
12.5	2206LS2206LS00047563 - BALLITO TO EMPANGENI FROM BALLITO BUSINESS PARK TAXI RANK, M4 NORTH,DIRECT TO TAWA ROAD,R34, TO "A" TAXI RANK DROPPING OFF ONLY AND RETURN EMPTY TO BALLITO BUSINESS PARK.				
12.6	2206LS2206LS00	0047564 - BALLITO TO DRIEFONTEIN			
		BUSINESS PARK TAXI RANK, PICK UP,SHAKASKRAAL TAX O BALLITO BUSINESS PARK TAXI RANK.	XI RANK TO	DRIEFONTEIN (DROP OFF AND PICK UP) AND RETURN ALONG	
12.7	FROM BALLITO	0047565 - BALLITO TO GLENDALE BUSINESS PARK,PICKING UP AND DROPPING OFF ALON(SAME ROUTE TO BALLITO BUSINESS PARK PICKING UP		ASHEAD, UMHLALI, BHIDAKHONA PRIMARY, GLENDALE SAPS AND NG OFF ALONG THE ROAD.	

5		transport		GAZETTE
		Transport		LGKZNG46-2023-FEB
	Statute State	Province of KwaZulu-Natal		REGION: ALL
1)	Application Nun	nber: APP0150176	2)	Gazette Number: LGKZNG46-2023-FEB
3)	Applicant: GS C ID NO. 79012855 Association: UN		4)	Applicant Address: 25 OCEANIC GROOVE PARK RYNIE 4182
5)	Existing Licence ID NO. NOT APP	e Holder: NOT APPLICABLE LICABLE	6)	Existing Licence Holder Address: NOT APPLICABLE
7)	Type of applicat	ion: NEW OPERATING LICENCE	8)	Operating Licence Number: NOTAVAILABLE
9)	Vehicle Type: M		10)	1 X 15 (SEATED) + 0 (STANDING)
11) 12.1	Region: UGU-O	GWINI 10053648 - UMZINTO TO DURBAN		
	DEPART FROM I R6129 (PARK RY INTO JEFFELS R INTO PRINCE MO MANGOSUTHU H S.J.SMITH HOST COAST ROAD, T PROCEED ALON	JMZINTO TAXI RANK, TURN LEFT INTO UMZINTO OLD MA NIE IXOPO ROAD), TURN LEFT INTO R104, THEN INTO N2 (OAD, DROP OFF POINT AT THE INTERSECTION OF PROS ZWAYLZENI DRICE, DROP OFF POINT EZIMBUZINI TAXI R HIGHWAY, DROP OFF POINT AT THE UMLAZI TEHUIS HOT EL ENTRANCE, PROCEED ALONG THE SOUTH COAST, D HEN TURN LEFT INTO EDWIN SWALES VC DRIVE, PROCE IG UMBILO ROAD THEN TURN RIGHT INTO GALE STREET AD PASSENGERS.	EFREEWAY SPECTION F ANK, PROC EL ENTRAI ROP OFF P ED TO UMI	TURN LEFT INTO PARK RYNIE – UMZINTO ROAD, TURN LEFT INTO / NORTH BOUND, TURN LEFT INTO JOYNER ROAD, TURN RIGHT ROAD, TURN RIGHT INTO OLD SOUTH COAST ROAD, TURN RIGHT EED ALONG PRINCE MCWAYIZENI DRIVE, TURN RIGHT INTO NCE, PROCEED ALONG SOUTH COAST ROAD, DROP OFF POINT AT YOINT AT MEREBANK RAILWAY STATION, PROCEED ALONG SOUTH BILO ROAD DROP OFF POINT AT KING EDWARD ENTRANCE, *T INTO WARWICK AVENUE, TURN RIGHT INTO THE RANK NO 2900-
	DEPART FROM INTERSECTION LEFT INTO THE RIGHT INTO R61	THE TAXI RANK 290-293 WARWICK AVENUE, DURBAN, TU WITH SMITH STREET, TURN RIGHT INTO SOUTHERN FRE R100, TURN RIGHT INTO R120, DROP OFF POINT AT THE	EWAY (M4) GJ CROOK NCE, TURN	NTO WEST STREET, TURN RIGHT INTO PARK STREET AT THE), LEFT INTO THE N2 SOUTH BOUND, PROCEED STRAIGHT, TURN IES HOSPITAL ENTRANCE, PROCEED ALONG THE R102, TURN RIGHT INTO PARK RYNIE UMZINTO ROAD, TURN RIGHT INTO THE PASSENGERS.
12.2	2209WC22067A1	0053656 - 9. UMZINTO TO PORT SHEPSTONE		
	BOUNDARY, TUR MISSION UMZUM INTERSECTION	RN LEFT INTO R102, DROP OFF ONLY AT HIBBERDENE AI /IBE ROAD, DROP OFF ONLY AT THE INTERSECTION OF F AND R102, DROP OFF ONLY AT SOUTH PORT, TURN OFF	LONG R102 R102 AND U ALONG R1	SPERANZA TO SEZELA ROAD, TURN RIGHT TO (N2) SOUTH 2, DROP OFF ONLY, AT THE INTERSECTION OF R102 PAIRVIEW JMZUMBE STATION ROAD, DROP OFF MELVILLE ROAD 102, DROP OFF ONLY AT THE SEA PARK ALONG R102, TURN RIGHT D RYDER ROAD, PROCEED INTO THE RANK, OFFLOAD AND PICK UP.
	RETURN JOURN	EY.		
	INTO COLLEY S LEFT INTO ESPE SHABALALA, DR	TREET, TURN LEFT INTO BAZLEY STREET, LEFT AGAIN IN RANZA SEZELA RAOD, DROP OF AT BURTON INTERSEC	ITO R102, 1 TION OF ES TURN RIGH	TONE STREET, TURN RIGHT INTO REYNOLD STREET, TURN RIGHT TURN RIGHT AGAIN IN N2 FREEWAY NORTH BOUNDARY, TURN SPERANZA SEZELA AND R102, DROP OFF AT KWA NYUSWA AT TI INTO UMZINTO OLD MAIN ROAD, TURN RIGHT INTO UMZINTO SERS.
12.3	2209WC2206LS0 (FORWARD JOU	0053655 - UMZINTO TO PORT ST. JOHNS RNEY)		
	DEPART FROM	JMZINTO TAXI RANK, TURN LEFT UMZINTO OLD MAIN RC 'H BOUND, UNTIL END OF FREEWAY, PROCEED ALONG F	AD, TURN R61, DIREC	LEFT INTO ESPERANZA SEZELA ROAD, TURN RIGHT INTO N2 T TO PORT ST. JOHNS MUNICIPALITY TAXI RANK.
	(RETURN JOUR	NEY)		
	SOUTH BROOM, OFF LOAD AT BU LOAD PASSENG PULANGWENI, C STANDARD BAN	PROCEED ALONG THE N2 FREEWAY, TURN LEFT AT THI IRTON POINT AND OFF LOAD PASSENGERS AT NYUSWA ERS AT NOLOVINI, OFF LOAD PASSENGERS AT MAHLUB IFF LOAD PASSENGERS AT CHIBINI, OFF LOAD PASSENG K, OFF LOAD PASSENGERS AT KISMET STORE, TURN RIV	E SEZELA II TURN OFF I STORE, O GERS AT ES	RAIGHT UNTIL THE BEGINNING OF N2 FREEWAY NORTH BOUND, AT NTERCHANGE, TURN LEFT AGAIN INTO ESPERANZA SEZELA ROAD, F, OFF LOAD AT SHABALALA POINT, OFF LOAD AT GILIBHENI, OFF FF LOAD PASSENGERS, BENEVA OFF LOAD PASSENGERS AT SPERANZA, OFF LOAD AT ENGEN GARAGE, OFF LOAD AT FNB AND IZINTO TAXI RANK, OFF LOAD PASSENGERS.
12.4		10053657 - UMZINTO TO SCOTTBURGH & RETURN.		
	UP AT UMZINTO LEFT INTO R612 PROCEED PICK ALONG R612, PI LANE, PICK UP A PICK UP AT RAIL INTO MAIN STRE INTO R102 DROI	SECONDARY SCHOOL POINT, TURN LEFT INTO COURT I DROP OFF AND PICK UP AT UMZINTO PRISON, PROCEEI UP AND DROP OFF AT KWA SMITH TURN OFF, PROCEED CK UP AND DROP OFF AT PENNY ROAD (PARK HILL GAR, NND DROP OFF AT HOME AFFAIRS TURN OFF, DROP OFF WAY STATION, DROP OFF AND PICK UP AT CONVENT R ET, BEACH ROAD, DROP OFF AND PICK AT THE PILLAY I	ROAD DROI D ALONG R PICK UP A AGE) PROC AND PICK OAD TURN MARKET, PI NG R102 DF	TURN LEFT INTO UMZINTO PARK RYNIE ROAD, DROP OFF AND PICK P OFF AND PICK UP AT OK FOOD MARKET PROCEED AND TURN 812 PICK UP AND DROP OFF AT KWAMELHLOENTOMBI POINT, IND DROP OFF AT ELLINGHAM ESTATES TURN OFF, PROCEED DEED ALONG THE SAME ROAD PICK UP AND DROP OFF AT KARIMS UP AT CAFÉ ERICA AND TOTAL GARAGE POINT, DROP OFF AND I OFF, PROCEED ALONG FIRST STREET PARK RYNIE TURN LEFT ROCEED ALONG MAIN STREET AT THE INTERSECTION TURN RIGHT ROP OFF AT SCOTTBURGH MALLTURN OFF, DROP OFF AND PICK 4 TAXI RANK.

		transport		GAZETTE
2		Department:		
- 4		Transport Province of KwaZulu-Natal		REGION: ALL
1	SAM			
12.5	FROM UMZINTC TO R102. DROP PROCEED ALOI ROAD (BAZLEY	OFF OR PICK UP BURTON INTERSECTION. NG R102 DROP OFF OR PICK UP KWA MAH ROAD) DROP OFF OR PICK UP AT INTERSE	DROP OFF / PICK UP / DROP OFF ON PICK U LOKOHLOKO COMPOUND, PICK UP OR DROF	HT INTO LAGOON DRIVE DROP OFF OR PICK UP
	P560 DROP OFF FARM ENTRANC UP KWA BURTO NDLOVINI, DROI OFF AND PICK U DROP OFF AT U MAIN ROAD PIC PICK UP AT KISI CHECKOUT PRC	OR PICK UP AT THE INTERSECTION OF P E. RETURN ALONG R102 DROP OFF AND F N INTERSECTION TURN LEFT TO ESPERAL OFF PICK UP KWA JIJI JUNCTION, DROP JP ECHIBINI, DROP OFF AND PICK UP AT E MZINTO MOTOR GARAGE AND PICK UP TL K UP AND DROP OFF UMZINTO TOWN BOA	560 AND R102 (KINGSDALE) TURN LEFT INTO 71CK UP AT KWA MAHLOKOHLOKO COMPOUN VZA SEZELA ROAD DROP OFF AND PICK UP H OFF AND PICK UP KWAHLANTI, DROP OFF AN SPERANZA DRIFT STORE TURN OFF DROP C IRN RIGHT TO UMZINTO OLD MAIN ROAD, DROP OF FF AT ADAMS DROP OFF, OR PICK UP AT CU	ND PICK UP AT BENEVA INTERSECTION, DROP DFF AND PICK UP UMZINTO RAILWAY STATION, FNB DROP OFF AND PICK UP PROCEED ALONG F AT QUICK FITT OR PICK UP DROP OFF OR
12.6	2209WC2209WC	00053649 - UMZINTO TO GHANDINAGER		
	AND PICK UP AT INTO OLD MAIN HAZELWOOD S ⁻ PICK UP AT THE RIGHT INTO FAL NIGHTINGALE A INTERSECTION DROP OFF AND	THE PARKING AREA ALONG THE UNNAMI ROAD P197/1, DROP OFF AND PICK UP AT TORE PROCEED ALONG OLD MAIN ROAD, INTERSECTION OF NIGHTINGALE ROAD, I CON ROAD DROP OFF AND PICK UP AT IN ND FALCON ROAD, TURN LEFT INTO NIGH OF FLAMINGO AND P197/1 (UMZINTO OLD	ED ROAD AT RIVÊRSIDÊ PARK. TURN RIGHT TEMPLE ROAD TURN OFF ALONG THE SAME TURN RIGHT INTO FLAMINGO ROAD LEADING OROP OFF AND PICK UP AT INTERSECTION O TERSECTION OF FALCON ROAD, DROP OFF TINGALE ROAD, TURN RIGHT INTO FLAMING MAIN ROAD), TURN LEFT INTO P197/1 DROP D MAIN ROAD P197/1 DROP OFF AND PICK U	AND PICK UP AT THE INTERSECTION OF O ROAD , DROP OFF AND PICK AT THE
12.7	2209WC2209WC (FORWARD JOU	00053651 - 4. UMZINTO TO MALANGENI AF RNEY)	REA	
	FIRST NATIONA THE SAME ROA PICK UP PASSE PROCEED ALON INTERSECTION, PICK UP PASSE DROP OFF AT N OFF AND PICK U ALONG D13 ROV ROAD, DROP OI MHANGAMKHUL UNNAMED ROAJ ROAD. NGPO OI AND PICK UP AT UMZ ROAD INTERSE THE SAME ROA PICK UP AT UMZ	L BANKS, TURN LEFT INTO ESPERANZA SE D, DROP AND PICK UP PASSENGERS AT E NGERS AT DRIFT STORE, PROCEED ALON IG THE SAME ROAD, DROP AND PICK UP F DROP AND PICK UP PASSENGERS AT AM, DROP AND PICK UP PASSENGERS AT AM, DROP AND PICK UP PASSENGERS AT AM, DROP AND PICK UP PASSENGERS AT AM, PAT THE D13 ROAD INTERSECTION, TUR VD, DROP OFF AND PICK UP AT NKOMBO II F AND PICK UP AT KWAMNGOMA TURN R U SCHOOL. PROCEED ALONG D13 ROAD I.D ROP OFF AND PICK UP AT KWATHUSI, F AND PICK UP AT KWAMASIGH AT AND KWAMTHIYANE. PROCEED ALONG THE L ACTION (PLANGWEN), DROP OFF AND PICK UP CTION (PLANGWEN), DROP OFF AND PICK UP AT ING STATION, TURN RIGHT INTO UMZINI F AND PICK UP AT KWAMASITHELA, TURN F KAND PICK UP AT KWAMASITHELA, TURN F AND PICK UP AT SUBMET TRADDING STOF F AND PICK UP AT KUSMET TRADING STOF IG THE SAME ROAD THEN TURN RIGHT INTO	IZELA ROAD, DROP AND PICK UP PASSENGE SPERANZA OLD MILL, DROP AND G THE SAME ROAD, DROP AND PICK UP PAS ASSENGERS AT EZIMANGWENI, DROP OFF A AHLUBI STORE (KWAHLANTI), DROP OFF AND LOVINI, DROP OFF AND PICK UP PASSENGERS LONG THE SAME ROAD, DROP AND PICK UF 102, DROP OFF AND PICK UP PASSENGERS N LEFT INTO D13. DROP OFF AND PICK UP A VTERSECTION THEN TURN RIGHT INTO AN U GHT INTO D13 ROAD. PROCEED ALONG THE JNTIL THE INTERSECTION WITH ESPERANZA DROP OFF AND PICK UP AT MNGQUBUZENI LEFT INTO BENEVA COMPOUND, DROP OFF INNAMED ROAD UNTIL BENEVA ESPARANZA AT EZIMANGWENI. DROP OFF AND PICK UP	D PICK UP PASSENGERS AT KWAJIJI RS AT GLIBENI INTERSECTION, DROP OFF AND AT N2 ON RAMP, PROCEED INTO R102 ROAD, AT OLD SEZELA ROAD INTERSECTION, DROP T KWASHANGE LOADING ZONE, PROCEED INNAMED ROAD, PROCEED ALONG THE SAME 5 SAME ROAD, PROCEED ALONG THE SAME 5 SAME ROAD, CROSS OVER TO THE CIRCLE, PROCEED ALONG THE UNNAMED FAND PICK UP AT MAGUNDENYANA, DROP OFF SZELA ROAD INTERSECTION, TURN LEFT AT PLANGWENI AND ESPERANZA SEZELA T ORIFT STORE TURN OFF. PROCEED ALONG AT SOMKHANDI HOSPITAL. DROP OFF AND AT STANDARD BANK AND FIRST NATIONAL DROP OFF AD PICK UP AT CHECKOUT.
12.8	DEPART FROM D13 ROAD, PRO ENTRANCE, PRO KELSO CLINIC S SAME ROAD AT RIGHT INTO R10 HOLIDAY RESO	CEED, TURN LEFT INTO R102, DROP OFF / DCEED AT TEA GARDEN, DROP OFF AND F HELTER, PROCEED AND TURN RIGHT INTO HAPPY WANDERERS CARAVAN PARK CIR 12, DROP OFF AND PICK UP AT ABRAMS FA	ND PICK UP AT SELBOURNE HOTEL GOLF C ICK UP AT AIRES NURSERY TURN OFF, PRO D KELSO STATION ROAD, DROP OFF AND PIC CLE, DROP OFF AND PICK UP PASSENGERS, RM, TURN OFF, PROCEED ALONG R102, DRO	CEED ALONG R102, DROP OFF AND PICK UP AT CK UP AT THE STATION, PROCEED ALONG THE
49.5	INTO R102, DRC STATION ROAD, PASSENGERS A NKOMBO POINT ROAD UMZINTO	PARK RYNIE STATION, TURN LEFT INTO R P OFF AND PICK UP PASSENGERS AT ABF TURN OFF PROCEED ALONG R102, DROP I, TPENNINGTON TEA GARDENS, TURN OFF , PROCEED ALONG D13 ROAD, AT INTERS AND TURN RIGHT INTO UMZINTO TAXI RA	XAMS FARMS, PROCEED ALONG R102, DROP OFF AND PICK UP PASSENGERS AT THE CLI , PROCEED, TURN RIGHT INTO D13 ROAD, D ECTION, TURN RIGHT INTO SEZELA ESPERAI	INIC SHELTER, DROP OFF AND PICK UP
12.9	2209WC2209WC (FORWARD JOU	00053653 - UMZINTO TO SHAYAMOYA RNEY)		
		THE UMZINTO TAXI RANK, TURN LEFT AT 1 O ROAD, OFF LOAD AT THE TOWNSHIP AN	THE UMZINTO MAIN ROAD, TURN LEFT INTO 1 D RETURN.	TOWN BOARD, PROCEED TO SHAYAMOYA
	(RETURN JOUR	NEY)		
		FIT, OFF LOAD AT KISMET, OFF LOAD AT A	SENGERS, TURN LEFT TO TOWN BOARD, OFI DAMS STORE, PROCEED TO UMZINTO AND C	F LOAD PASSENGERS, TURN RIGHT AND OFF DFF LOAD AT UMZINTO TAXI RANK AND OFF

		transport Department: Transport Province of KwaZulu-Natal	GAZETTE LGKZNG46-2023-FEB REGION: ALL
12.10	2209WC2209WC	200053654 - UMZINTO TO LUSIKISIKI.	
	FORWARD JOU	RNEY.	
			NN ROAD, TURN LEFT INTO ESPERANZA SEZELA ROAD, TURN RIGHT INTO CEED ALONG R61 DIRECT TO LUSIKISIKI MUNICIPALITY TAXI RANK.
	RETURN JOURN	IEY.	
	AT SOUTH BRO	OM, PROCEED ALONG THE N2 FREEWAY, TURN LEFT AT S SENGERS AT EPULANGWENI, OFF LOAD PASSENGERS AT E, OFF LOAD KISMET STORE AND OFF LOAD AT CHECKOU	ROCEED STRAIGHT UNTIL THE BEGINNING OF N2 FREEWAY NORTH BOUND EZELA INTER CHANGE, TURN LEFT AGAIN INTO ESPERANZA SEZELA ROAD, CHIBINI AND OFF LOAD PASSENGERS AT ESPERANZA, OFF LOAD AT T STORE UMZINTO, PASS ROBOTS, TURN RIGHT, OFF LOAD PASSENGERS
12.11	2209WC2209WC	00053658 - UMZINTO TO DUMISA.	
	FORWARD JOU	RNEY.	
	PARKING AREA TEMPLE ROAD, PROCEED ALON PROCEED ALON DROP OFF AND ON THE SAME F	, PROCEED TO THE UMZINTO OLD MAIN ROAD AND TURN I DROP OFF AND PICK UP PASSENGERS AT HAZELWOOD S IG THE D153 ROAD, THEN DROP OFF AND PICK UP AT KAR IG THE D153 ROAD THEN DROP OFF AND PICK UP PASSEN PICK UP PASSENGERS AT KWA MAKHANYA, PROCEED AL	LEFT INTO RIVERSIDE PARK, DROP OFF AND PICK UP PASSENGERS AT THE LEFT, ALONG THE MAIN ROAD, DROP OFF AND PICK UP PASSENGERS AT TORE, PROCEED ALONG THE OLD MAIN ROAD, TURN LEFT INTO D153 ROAD, IMS, PROCEED ALONG D153 ROAD, DROP OFF AND PICK UP AT OQALWENI, IGERS AT GODENI, DROP OFF AND PICK UP PASSENGERS AT MALUNGISA, ONG THE SAME D153, DROP OFF AND PICK UP AT KWA NGCOBO, PROCEED IROP OFF AND PICK UP PASSENGERS AT KWAMVUBU ESIQIWINI, PROCEED SA ERINGINI.
	FORWARD JOU	RNEY.	
	PROCEED ALON PASSENGERS A ALONG THE SAI KWAMALUNGIS. ROAD (D153), TI SAME ROAD, PI	IG THE SAME ROAD, PICK UP AND DROP OFF PASSENGER IT KWANGCOBO STORE, PROCEED ALONG THE SAME ROA WE ROAD, PICK UP AND DROP OFF PASSENGERS AT KWAN A, PROCEED PICK UP AND DROP OFF AT OQALWENI, PROC URN RIGHT INTO UMZINTO OLD MAIN ROAD, PICK UP AND CK UP AND DROP OFF PASSENGERS AT TEMPLE ROAD, PI	ED ALONG D153 ROAD, PICK UP AND DROP AT KWAMBULU ESIQIWINI, S AT KWANTOBELA STORE PROCEED, PICK UP AND DROP OFF D, PICK UP AND DROP OFF PASSENGERS AT EDIPHWINI RANK, PROCEED AKHANYA, PROCEED PICK UP AND DROP OFF PASSENGERS AT ZEED AND PICK PASSENGERS AT KARIMS, PROCEED ALONG THE SAME DROP OFF PASSENGERS AT HAZELWOOD STORE, PROCEED ALONG THE ROCEED ALONG THE OLD MAIN ROAD, TURR RIGHT INTO RIVERSIDE PARK O UMZINTO OLD MAIN ROAD, TURN LEFT INTO UMZINTO TAXI RANK.
12.12	2209WC31001F1	0053650 - UMZINTO TO BHIZANA AND RETURN:	
	FREEWAY SOU RETURN: DEPART FROM BOUND AT SOU SEZELA ROAD,	THBOUND UNTIL THE END OF THE FREEWAY PROCEED AL BHIZANA TAXI RANK AND TURN RIGHT INTO R61 FREEWAY THBROOM PROCEED ALONG THE N2 FREEWAY, TURN LEF OFF LOAD AT BURTON AND OFF LOAD AT NYUSWA, OFF L	OAD, TURN LEFT ESPERANZA SEZELA ROAD AND TURN RIGHT INTO ONG R61 DIRECT TO BHIZANA TAXI RANK. ? PROCEED STRAIGHT UNTIL BEGINNING OF THE N2 FREEWAY NORTH T AT THE SEZELA INTERSECTION, TURN LEFT AGAIN INTO ESPERANZA AOD AT KWA SHABALALA, OFF LOAD AT GILBHEN , OFF LOAD AT NDLOVIN EPULANGWEN, OFF LOAD AT CHIBINI, OFF LOAD AT ESPERANZA , OFF
	LOAD AT ENGIN		KISMET STORE AND OFF LOAD AT CHECKOUT STORE , PASS ROBOT

		transport Department: Transport Province of KwaZulu-Natal		GAZETTE LGKZNG46-2023-FEB REGION: ALL
4)	Application Nu	nber: APP0150195	2)	Gazette Number: LGKZNG46-2023-FEB
1) 3)	Applicant: JZ M ID NO. 6602055	NGOMA	2) 4)	Applicant Address: P O BOX 43113 INANDA DURBAN KWA-ZULU NATAL 4310
5)	Existing Licenc ID NO. NOT APP	e Holder: NOT APPLICABLE PLICABLE	6)	Existing Licence Holder Address: NOT APPLICABLE
7)	Type of applica	tion: NEW OPERATING LICENCE	8)	Operating Licence Number: NOTAVAILABLE
, 9) 11)	Vehicle Type: M Region: NINGIZ		10)	1 X 22 (SEATED) + 0 (STANDING)
12.1	FROM AN APPR ALONG THE WA ALEXANDER AV RIGHT INTO CH REVERSE.	Y),LEFT INTO P725 INTO MANGOSUTHU HIGHWAY, RIGHT 'ENUE, INTO ALEXANDER AVENUE TAXI RANK, ISIPINGO A' URCH LANE, LEFT INTO OLD MAIN ROAD AND PROCEED T	INTO PRI	017, LEFT INTO D1011, INTO INWABE ROAD (PICK UP AND DROP NCE MCAIZENI DRIVE, RIGHT INTO OLD MAIN ROAD, RIGHT INTO RI INTO AND ALONG ALEXANDER AVENUE, INTO THOMAS AVENUE YAMENI ALONG THE REMAINDER OF THE FORWARD ROUTE IN
12.2	ENGONYAMENI	00049711 - CHARTER SERVICE - ISIPINGO N PROVINCE ONLY AND NO PICKING UP OR SETTING DOW		
12.3		0049710 - CONDITIONS:	NOFFAC	
	1. PASSENGER	S MAY BE PICKED UP AND/ OR SET DOWN ONLY AT DESIG	NATED TA	XI RANKS OR TAXI STOPS, WHICH SHALL EXCLUDE BUS STOPS.
		UND TRIP TO ISIPINGO, NO PASSENGERS MAY BE PICKED R AVENUE TAXI RANK.	UP EN R	OUTE FROM ENTERING MANGOSUTHU HIGHWAY UNTIL REACHING
	3. ON THE RETU	JRN TRIP TO ENGONYAMENI, NO PASSENGERS MAY BE SE	ET DOWN	UNTIL REACHING P 225.
		ANKING ON PRIVATE PROPERTY IS NOT PERMITTED WITH LIED TO THE BOARD.	OUT THE	WRITTEN PERMISSION OF THE LANDLORD, A COPY OF WHICH
		, THE PICKING UP OR SETTING DOWN OF PASSENGERS O		N A COMMON ROUTE AS CONTEMPLATED BY SECTION 88(2)(B) OF ROUTE ARE NOT PERMITTED . A COPY OF SUCH AGREEMENT MUST
		THER ON - STREET OR OFF - STREET, ONLY THE TAXIS THE VEHICLES MUST HOLD ELSEWHERE AT DESIGNATED HOL		BE ACCOMODATED IN THE DERMACATED AREA MAY OCCUPY THE EAS.
		TS OR LETTERS OF AUTHORITY MUST BE PRODUCED IN R TIES AND IN PARTICULAR INTER-PROVINCIAL DESTINATIO		OF ALL RANKS IN MUNICIPAL AREAS, IN PARTICULAR MAJOR
	GOOD FAITH AN CONFLICT DUE	ID THAT SUCH ROUTE WILL BE INVALID SHOULD IT TRANS	PIRE THA	CONDITION THAT IT HAS BEEN APPROVED AND ALLOCATED IN IT THE ROUTE OR PORTION THEREOF WILL, OR HAS CAUSED INFORMATION SUPPLIED TO THE BOARD OR AS A RESULT OF AN E BOARD FOR CORRECTION.
		MUST BE COVERED BY MOTOR VEHICLE INSURANCE AS	WELL AS	PERSONAL LIABILITY INSURANCE
12.4	KZPRERC2784290 - NGONYAMENI (NDLADLAMA) FROM NGONYAMENI TAXI RANK ON P725 PICK AND DROP PASSENGERS PASS MADUNDUBE PRIMARY SCHOOL PICK AND DROP PASSENGERS, CONTINUE AND TURI LEFT TO UNNAMED ROAD PICK AND DROP PASSENGERS AND PASS KHULABEBUKA HIGH SCHOOL PICK AND DROP PASSENGERS, AND RETURN BACK ON AN UNNAMED ROAD PICK AND DROP PASSENGERS, RIGHT TO P725 (M30) PICK AND DROP PASSENGERS, D725 BECOMES MANGOSUTHU HIGHWAY, LEFT TO UKHOZI ROAD PICK AND DROP PASSENGERS, RIGHT TO NQWELE ROAD PICK AND SET DOWN PASSENGERS, LEFT TO MANGOSUTHU HIGHWAY, LEFT TO UKHOZI ROAD PICK AND DROP PASSENGERS, RIGHT TO NQWELE ROAD PICK AND SET DOWN PASSENGERS, LEFT TO MANGOSUTHU HIGHWAY YLOK AND SET DOWN PASSENGERS AT THE COMER OF MANGOSUTHU HIGHWAY AND NYATHI ROAD, RIGHT TO M4, RIGHT TO PIXLE KASEME (WEST STREET), LEFT TO JOSEPH NDULI (RUSSELL STREET) TAXI RANK. NOTE: AFTER THE CORNER OF MANGOSUTHU AND INYATHI ROAD NO PASSENGERS MUST BE PICKED UP ON THE ROUTE TO DURBAN.			
		. STREET TAXI RANK, LEFT TO MONTY NAICKER STREET (I JTHU HIGHWAY AND RETURN TO ENGONYAMENI ON THE S		EET), LEFT TO DAVID WEBSTER STREET, INTO M4, RIGHT TO M30, JTE.
12.5	FROM NGONYA D1071 PICK ANI PASSENGERS, DROP PASSENG PASSENGERS,	D DROP OFF PASSENGERS, RIGHT TO D1011 PICKUP AND RIGHT TO P725 (M30) PICK AND DROP PASSENGERS, D729 GERS RIGHT TO NQWELE ROAD PICK AND DROP OFF PASS	DROP OF 5 BECOM SENGERS	140 , AND RETURN AT ETHININI WHICH IS STILL ON M40 , LEFT TO F PASSENGERS , LEFT TO P725(M30) PICK UP AND DROP OFF ES MANGOSUTHU HIGHWAY , LEFT TO UKHOZI ROAD PICK AND , LEFT TO MANGOSUTHU HIGHWAY PICK AND DROP OFF IGHT TO M4, RIGHT TO PIXLE KASEME (WEST STREET), LEFT TO
12.6	FROM NGONYA RETURN BACK OFF PASSENGE HIGHWAY, LEFT MANGOSUTHU NYERERE AVEN	ON D1031, PICK AND DROP PASSENGERS , LEFT TO D1071 RS , LEFT TO P725 PICK UP AND DROP OFF PASSENGERS TO UKHOZI ROAD PICK AND DROP PASSENGERS RIGHT HIGHWAY TO SOUTH COAST ROAD, LEFT TO M7, LEFT R10	PICKUP , P725 (M TO NQWE 2, RIGHT	ID DROP OFF PASSENGERS, DRIVE FOR 2,9 KILOMETERS AND AND DROP OFF PASSENGERS, RIGHT TO D1011 PICKUP AND DROP 30) PICK AND DROP PASSENGERS, D725 BECOMES MANGOSUTHU LE ROAD PICK AND DROP OFF PASSENGERS, LEFT TO TO GALE STREET, RIGHT TO CHE GUEVARA STREET, INTO JULIUS RKET ROAD, TO JOSEPH NDULI (RUSSELL STREET) TAXI RANK



12.7



REGION: ALL

KZPRERC2784437 - NGONYAMENI (SKONTSHE) TO DURBAN FROM ENGONYAMENI TAXI RANK ON P725, INTO D1101, PICK UP AND DROP OFF PASSENGERS, RIGHT TO D1071 PICKUP AND DROP PASSENGERS, DRIVE FOR 2,4 KILOMETERS AND RETURN ON D1071, LEFT ON D 1101, PICKUP AND DROP OFF PASSENGERS , LEFT TO D725(M30) PICK UP AND DROP OFF PASSENGERS , D725 BECOMES MANGOSUTHU HIGHWAY, LEFT TO UKHOZI ROAD PICK AND DROP PASSENGERS RIGHT TO NQWELE ROAD PICK AND DROP OFF PASSENGERS LEFT TO MANGOSUTHU HIGHWAY PICK AND DROP OFF PASSENGERS TO SOUTH COAST ROAD, LEFT TO M7, LEFT RI02, RIGHT TO GALE STREET, RIGHT TO CHE GUEVARA STREET, INTO JULUIS NYERE AVENUE, RIGHT TO JOHANNES NKOSI STREET, RIGHT TO R102, INTO MARKET ROAD, TO JOSEPH NDULI (RUSSELL STREET) TAXI RANK AND BACK TO NGONYAMEMI ON THE SAME ROUTE.

		transport Department: Transport Province of KwaZulu-Natal		GAZETTE LGKZNG46-2023-FEB REGION: ALL
1)	Application Nu	nber: APP0150199	2)	Gazette Number: LGKZNG46-2023-FEB
3)	Applicant: JZ M ID NO. 6602055	NGOMA	4)	Applicant Address: P O BOX 43113 INANDA DURBAN KWA-ZULU NATAL 4310
5)	Existing Licenc ID NO. NOT APP	e Holder: NOT APPLICABLE PLICABLE	6)	Existing Licence Holder Address: NOT APPLICABLE
7)	Type of applica	tion: NEW OPERATING LICENCE	8)	Operating Licence Number: NOTAVAILABLE
, 9) 11)	Vehicle Type: M Region: NINGIZ		10)	1 X 22 (SEATED) + 0 (STANDING)
12.1	FROM AN APPR ALONG THE WA ALEXANDER AV RIGHT INTO CH REVERSE.	Y),LEFT INTO P725 INTO MANGOSUTHU HIGHWAY, RIGHT ENUE, INTO ALEXANDER AVENUE TAXI RANK, ISIPINGO A	INTO PRI	017, LEFT INTO D1011, INTO INWABE ROAD (PICK UP AND DROP NCE MCAIZENI DRIVE, RIGHT INTO OLD MAIN ROAD, RIGHT INTO RI INTO AND ALONG ALEXANDER AVENUE, INTO THOMAS AVENUE YAMENI ALONG THE REMAINDER OF THE FORWARD ROUTE IN
12.2	ENGONYAMENI			
12.3		0049710 - CONDITIONS:	IN OF FAC	
	1. PASSENGER	S MAY BE PICKED UP AND/ OR SET DOWN ONLY AT DESIG	NATED TA	XI RANKS OR TAXI STOPS, WHICH SHALL EXCLUDE BUS STOPS.
		UND TRIP TO ISIPINGO, NO PASSENGERS MAY BE PICKED R AVENUE TAXI RANK.	O UP EN R	OUTE FROM ENTERING MANGOSUTHU HIGHWAY UNTIL REACHING
	3. ON THE RETU	JRN TRIP TO ENGONYAMENI, NO PASSENGERS MAY BE S	ET DOWN	UNTIL REACHING P 225.
		ANKING ON PRIVATE PROPERTY IS NOT PERMITTED WITH LIED TO THE BOARD.	IOUT THE	WRITTEN PERMISSION OF THE LANDLORD, A COPY OF WHICH
		, THE PICKING UP OR SETTING DOWN OF PASSENGERS C		N A COMMON ROUTE AS CONTEMPLATED BY SECTION 88(2)(B) OF ROUTE ARE NOT PERMITTED . A COPY OF SUCH AGREEMENT MUST
		THER ON - STREET OR OFF - STREET, ONLY THE TAXIS T VEHICLES MUST HOLD ELSEWHERE AT DESIGNATED HO		BE ACCOMODATED IN THE DERMACATED AREA MAY OCCUPY THE EAS.
		IS OR LETTERS OF AUTHORITY MUST BE PRODUCED IN F TIES AND IN PARTICULAR INTER-PROVINCIAL DESTINATION		OF ALL RANKS IN MUNICIPAL AREAS, IN PARTICULAR MAJOR
	GOOD FAITH AN CONFLICT DUE	ID THAT SUCH ROUTE WILL BE INVALID SHOULD IT TRANS	SPIRE THA OR FALSE	CONDITION THAT IT HAS BEEN APPROVED AND ALLOCATED IN IT THE ROUTE OR PORTION THEREOF WILL, OR HAS CAUSED INFORMATION SUPPLIED TO THE BOARD OR AS A RESULT OF AN E BOARD FOR CORRECTION.
		MUST BE COVERED BY MOTOR VEHICLE INSURANCE AS	WELL AS	PERSONAL LIABILITY INSURANCE
12.4	KZPRERC2784290 - NGONYAMENI (NDLADLAMA) FROM NGONYAMENI TAXI RANK ON P725 PICK AND DROP PASSENGERS PASS MADUNDUBE PRIMARY SCHOOL PICK AND DROP PASSENGERS, CONTINUE AND TURN LEFT TO UNNAMED ROAD PICK AND DROP PASSENGERS AND PASS KHULABEBUKA HIGH SCHOOL PICK AND DROP PASSENGERS, AND RETURN BACK ON AN UNNAMED ROAD PICK AND DROP PASSENGERS, RIGHT TO P725 (M30) PICK AND DROP PASSENGERS, D725 BECOMES MANGOSUTHU HIGHWAY, LEFT TO UKHOZI ROAD PICK AND DROP PASSENGERS, RIGHT TO NQWELE ROAD PICK AND SET DOWN PASSENGERS, LEFT TO MANGOSUTHU HIGHWAY, LEFT TO UKHOZI ROAD PICK AND DROP PASSENGERS, RIGHT TO NQWELE ROAD PICK AND SET DOWN PASSENGERS, LEFT TO MANGOSUTHU HIGHWAY LICK AND SET DOWN PASSENGERS AT THE COMER OF MANGOSUTHU HIGHWAY AND NYATHI ROAD, RIGHT TO M4, RIGHT TO PIXLE KASEME (WEST STREET), LEFT TO JOSEPH NDULI (RUSSELL STREET) TAXI RANK. NOTE: AFTER THE CORNER OF MANGOSUTHU AND INYATHI ROAD NO PASSENGERS MUST BE PICKED UP ON THE ROUTE TO DURBAN.			
	INTO MANGOSU	THU HIGHWAY AND RETURN TO ENGONYAMENI ON THE		EET), LEFT TO DAVID WEBSTER STREET, INTO M4, RIGHT TO M30, JTE.
12.5	FROM NGONYA D1071 PICK ANI PASSENGERS, DROP PASSENG PASSENGERS,) DROP OFF PASSENGERS, RIGHT TO D1011 PICKUP AND RIGHT TO P725 (M30) PICK AND DROP PASSENGERS, D72 GERS RIGHT TO NQWELE ROAD PICK AND DROP OFF PAS	DROP OF 5 BECOMI SENGERS	140, AND RETURN AT ETHININI WHICH IS STILL ON M40, LEFT TO F PASSENGERS, LEFT TO P725(M30) PICK UP AND DROP OFF ES MANGOSUTHU HIGHWAY, LEFT TO UKHOZI ROAD PICK AND LEFT TO MANGOSUTHU HIGHWAY PICK AND DROP OFF IGHT TO M4, RIGHT TO PIXLE KASEME (WEST STREET), LEFT TO
12.6	FROM NGONYA RETURN BACK OFF PASSENGE HIGHWAY, LEFT MANGOSUTHU NYERERE AVEN	ON D1031, PICK AND DROP PASSENGERS , LEFT TO D107 RS , LEFT TO P725 PICK UP AND DROP OFF PASSENGERS TO UKHOZI ROAD PICK AND DROP PASSENGERS RIGHT HIGHWAY TO SOUTH COAST ROAD, LEFT TO M7, LEFT R1	1 PICKUP / S, P725 (M TO NQWE 02, RIGHT	ID DROP OFF PASSENGERS , DRIVE FOR 2,9 KILOMETERS AND AND DROP OFF PASSENGERS , RIGHT TO D1011 PICKUP AND DROP 30) PICK AND DROP PASSENGERS, D725 BECOMES MANGOSUTHU LE ROAD PICK AND DROP OFF PASSENGERS , LEFT TO TO GALE STREET, RIGHT TO CHE GUEVARA STREET, INTO JULIUS RKET ROAD, TO JOSEPH NDULI (RUSSELL STREET) TAXI RANK



12.7

GAZETTE LGKZNG46-2023-FEB

REGION: ALL

KZPRERC2784437 - NGONYAMENI (SKONTSHE) TO DURBAN FROM ENGONYAMENI TAXI RANK ON P725, INTO D1101, PICK UP AND DROP OFF PASSENGERS, RIGHT TO D1071 PICKUP AND DROP PASSENGERS, DRIVE FOR 2,4 KILOMETERS AND RETURN ON D1071, LEFT ON D 1101, PICKUP AND DROP OFF PASSENGERS , LEFT TO D725(M30) PICK UP AND DROP OFF PASSENGERS , D725 BECOMES MANGOSUTHU HIGHWAY, LEFT TO UKHOZI ROAD PICK AND DROP PASSENGERS RIGHT TO NQWELE ROAD PICK AND DROP OFF PASSENGERS LEFT TO MANGOSUTHU HIGHWAY PICK AND DROP OFF PASSENGERS TO SOUTH COAST ROAD, LEFT TO M7, LEFT RI02, RIGHT TO GALE STREET, RIGHT TO CHE GUEVARA STREET, INTO JULUIS NYERE AVENUE, RIGHT TO JOHANNES NKOSI STREET, RIGHT TO R102, INTO MARKET ROAD, TO JOSEPH NDULI (RUSSELL STREET) TAXI RANK AND BACK TO NGONYAMEMI ON THE SAME ROUTE.

		transport Department: Transport Province of KwaZulu-Natal		GAZETTE LGKZNG46-2023-FEB REGION: ALL
1)	Application Nun	nber: APP0150236	2)	Gazette Number: LGKZNG46-2023-FEB
3)	Applicant: MH H ID NO. 50101956 Association: KL		4)	Applicant Address: PO BOX 4209 EZAKHENI
				3381
5)	Existing Licence ID NO. NOT APP	e Holder: NOT APPLICABLE PLICABLE	6)	Existing Licence Holder Address: NOT APPLICABLE
7)	Type of applicat	ion: NEW OPERATING LICENCE	8)	Operating Licence Number: NOTAVAILABLE
9)	Vehicle Type: M	INIBUS	10)	1 X 15 (SEATED) + 0 (STANDING)
11)	Region: UTHUK	ELA		
12.1	2202DH2100BF0	0051129 - UMBULWANE TO LADYSMITH / LYELL S	STREET TAXI RANK	
				TURN RIGHT INTO MADIBA ROAD INTO CEMETRY ROAD, TURN JRN LEFT INTO CRAWSHAW ROAD AND TURN INTO LYLL STREET
	ALTERNATIVELY RANK.	7, FROM ALFRED STREET TURN LEFT INTO MUR	CHISON STREET, TU	JRN LEFT INTO KING STREET TURN INTO LYELL STREET TAXI
		TAXI RANK COMMUNITY HALL, TURN LEFT INTO EA IN PIETERS, TURN LEFT INTO BLUE STREET,		URN LEFT INTO PIETERS, TURN LEFT INTO WESTERN GATE PIETERS TAXI RANK.
	ALTERNATIVELY	, FROM PIETERS ROAD TURN LEFT INTO P333 R	OAD, TURN RIGHT	INTO PIETERS INDISTRIAL AREAS IN PIETERS, TURN LEFT INTO

		transport Department: Transport Province of KwaZulu-Natal		GAZETTE LGKZNG46-2023-FEB REGION: ALL
1)	Application Nur	nber: APP0150242	2)	Gazette Number: LGKZNG46-2023-FEB
3)	Applicant: GS K ID NO. 88021554 Association: NC	24089	4)	Applicant Address: 1606 BHEJANE STREET GLENCOE 2930
5)	Existing Licence ID NO. NOT APF	e Holder: NOT APPLICABLE LICABLE	6)	Existing Licence Holder Address: NOT APPLICABLE
7)	Type of applicat	ion: NEW OPERATING LICENCE	8)	Operating Licence Number: NOTAVAILABLE
9)	Vehicle Type: M	INIBUS	10)	1 X 15 (SEATED) + 0 (STANDING)
11)	Region: UTHUK	ELA		
12.1	HOUSE 1606 BH FROM HOUSE 1 STRAIGHT TURN CHILDREN THED STREET HOUSE PROCEED TO JC GLENCOE THEN FAMILY UNIT PIC NO. 1601 PICK-U UP 2 CHILDREN PROCEED TO JC	I RIGHT TO DLADLA STREET HOUSE NO.619 PICK-UP I TURN LEFT BACK TO DLADLA STREET PROCEED T NO.570 PICK-UP 1 CHILD AND ALSO HOUSE NO.568 DIN BIGGARS STREET HOUSE NO.47 PICK-UP 2 CHIL PROCEED TO SITHEMBILE LOCATION TO PICK UP S CX UP 2 CHILDREN PROCEED WITH KHUMALO STREI P 2 CHILDREN PROCEED TO NINGIZIMU PICK UP 1 PROCEED TO NTABENI STREET PICK UP 1. CHILD A	A CHILDREN PF O MYEZANE STF PICK-UP 1 CHILD DREN PROCEED SECOND LOAD O ET HOUSE NO.16 HILD AT HOUSE T HOUSE NO.510	PROCEED HOUSE NO. 1625 PICK-UP 2 CHILDREN PROCEED ROCEED TO SIBONGUMUSA STREET HOUSE NO.644 PICK- UP 2 REET HOUSE NO. 1160 PICK UP 3 CHILDREN PROCEED TO NTABENI D PROCEED TO JOIN NDUMENI STREET TO JOIN MAIN ROAD R602 TO OFF-LOAD 15 CHILDREN AT GLENCOE PRIMARY SCHOOL IN F CHILDREN AGAIN PROCEED TO KHUMALO STREET HOUSE NO.4 252 PICK-UP 1 CHILD HOUSE NO.1606 PICK-UP 1 CHILD, HOUSE NO.1345 PROCEED TO MPENTSISI STREET HOUSE NO.1822 PICK D PROCEED TO NDUMENI STREET HOUSE NO.284 PICK-UP 1 CHILD THER 11 CHILDREN AT ML SULTAN HIGH SCHOOL AND IN THE

		transport Department: Transport Province of KwaZulu-Natal		GAZETTE LGKZNG46-2023-FEB REGION: ALL
1)	Application Num	iber: APP0150270	2)	Gazette Number: LGKZNG46-2023-FEB
3)	Applicant: BD M ID NO. 65012304 Association: NC	57088	4)	Applicant Address: 20 CAMPHOR CRESCENT LADYSMITH 3370
5)	Existing Licence ID NO. NOT APP	e Holder: NOT APPLICABLE LICABLE	6)	Existing Licence Holder Address: NOT APPLICABLE
7)	Type of applicat	ion: NEW OPERATING LICENCE	8)	Operating Licence Number: NOTAVAILABLE
9)	Vehicle Type: M	INIBUS	10)	1 X 15 (SEATED) + 0 (STANDING)
11)	Region: UTHUK	ELA		
	TOYOTA QUANT THEN TURN LEF RIGHT ONTO MA TURN LEFT ONT PICK-UP 1 CHILL RIGHT ONTO CE CHILD U-TURN, I OF VIOLA ROAD TURN LEFT ONT AT 06:24AM PICK JUNCTION TURN ONTO SURAT RC AVENUE, APPRC AVENUE, APPRC AVENUE, APPRC AVENUE, APPRC AVENUE, APPRC AVENUE, APPRC AVENUE, APPRC AVENUE, APPRC CHILDREN, DRIV AFTER ROBOT J TURN LEFT JOIN ROBOT JOIN CO CHILDREN DRIV 07:05AM, DROP 4 DRIVE, DRIVE ST CHILDREN DRIV GELOFTE ROAD LEFT TO FAIRCL PRIMARY TURN ROAD SHORT RI (OPPOSITE SES)	T ONTO GUMTREE ROAD STOP AT HOUSE NO. 18 AT 05: RULA CRESENT TURN LEFT ONTO MAPLE CRESCENT S O MARULA CRESCENT, TURN RIGHT ONTO BEGONIA, S N, TURN AROUND AND DRIVE OUT OF VERBENIA CRESC NETARY ROAD, TURN LEFT ONTO VIOLA ROAD, SHORT DRIVE OUT OF COLEUS DRIVE, TURN RIGHT ONTO VIOL TURN LEFT ONTO DAFFODIL DRIVE STOP O DIANTHUS SHORT LEFT ONTO DAFFODIL DRIVE STOP (UP 1 CHILD, U-TURN, DRIVE OUT OF DAFFODIL DRIVE STOP IGGHT ONTO JANTHA ROAD, TURN LEFT ONTO TO KANDAU DAD STOP AT HOUSE NO.33 AT 06:33AM, PICK UP 2 CHIL JACH 4-WAY STOP AND CONTINUE STRAIGHT, APPROAC FFIC CIRCLE, TURN LEFT AT THE TRAFFIC CIRCLE ONTO DUT OF FORBES STREET APPROACH TRAFFIC CIRCLE, JUR UE STRAIGHT, APPROACH SECOND ROBOT CONTINUE ST CONVERT ROAD, GO SRAIGHT DOWN APPROACH 4-WAY CHRANE STREET, DRIVE STRAIGHT UP TURN RIGHT ONTO E OUT OF LITLE EGERTON, TURN RIGHT CONTRAER RO CHOT OF LITLE EGERTON, TURN RIGHT COCHRANE RO FF 1 CHILD DRIVE OUT OF HAASDAS, TURN RIGHT ONT FOUT OF LITLE EGERTON, TURN RIGHT ONT OE-WET STREET, JURNE CUT OF MONUMENT, TURN RIGHT ONTO DE-WET STREET, JURNE CONVERT ROAD, GO SHAIGHT DOWN APPROACH 4-WAY STOP AT HE STOP SIGN, TURN RIGHT ONTO E OUT OF LITLE EGERTON, TURN RIGHT COCHRANE RO DF 1 CHILD DRIVE OUT OF HAASDAS, TURN RIGHT ONT RAIGHT UP TURN RIGHT ONTO DE-WET STREET, JURNE CUT OF MONUMENT, TURN RIGHT ONTO DE-WET STREET, JURNE CUT OF MONUMENT, TURN RIGHT ONTO DE-WET STREET, JURNE CUT OF ANDUMENT, JURN RIGHT ONTO MEAPTORACH 4 WAY STOP. CON OUGH ROAD, SHORT RIGHT TO MKHHMBA PRIMARY SC LEFT ONTO FAIRCLOUGH ROA	CACIAVALL STAM, PICK STOP 06:00 / HORT RIGH ENT, TURN RIGHT ONT A ROAD STIC TO PROTEA > AT 06:23AM RIGHT ONT HAR AVENU DREN. U-TL CH 3-WAY S' D FORBES S AT THE TRA D FORBES S AT THE TRA STRAIGHT, D SETTLERS DAD GO STRA MINUE STR HOD, STOP, CC TO RANCIS RIGHT TO I RIGHT TO I STINUE STR HOOL, STO P GO STRA	Y CARE E LADYSMITH AT 05:50AM TURN RIGHT ONTO MARULA CRESCENT UP 1 CHILD MAKE A U-TURN, DRIVE OUT OF GUMTREE, TURN AND THOUSE NO.5, PICK UP 2 CHILDREN, TURN AND DRIVE BACK, IT ONTO VERBENIA CRESCENT STOP 06:05AM AT HOUSE NO.8677 LEFT ONTO BEGONIA, TURN RIGHT ONTO MARULA DRIVE, TURN O COLEUS DRIVE STOP AT 06:10AM AT HOUSE NO.21, PICK UP 1 DP AT HOUSE NO.84 AT 06:14AM, PICK 1 CHILD U-TURN, DRIVE OUT DRIVE STOP AT 06:19AM HOUSE NO.45, PICK-UP 2 CHILDREN, M AT HOUSE NO.49, PICK UP 11 CHILD AND STOP AT HOUSE NO.46 O DIANTHUS DRIVE, TURN LEFT ON TO PROTEA DRIVE, AT THE T- IE APPROACH 3 WAY STOP CONTINUE STRAIGHT TURN RIGHT IRN DRIVE OUT OF SURAT ROAD, TURN RIGHT ON TO KANDAHAR TOP AHEAD BEFORE I TURN LEFT ONTO PRINCESS STREET, STREET, STOP AT HOUSE NUMBER 3 AT 06:43AM PICK UP 1 CHILD, FFIC CIRCLE TURN LEFT ONTO PRINCESS STREET, DP HEAD BEFORE I TURN LEFT ONTO PRINCESS STREET, DY HEAD BEFORE I TURN LEFT ONTO PRINCESS STREET, DY HEAD BEFORE I TURN LEFT ONTO PRINCESS STREET, DY HEAD BEFORE I TURN LEFT ONTO AND AHAR TOP AHEAD BEFORE I TURN LEFT ONTO AND AHAR TOP AHEAD BEFORE I TURN LEFT ONTO AND AHAR DY HUR DUT OF SURAT ROAD, TURN RIGHT ON TO KANDAHAR TOP AHEAD BEFORE I TURN LEFT ONTO AND OF 53 D RIVE, TURN LEFT ONTO KING STREET APPROACH HOBOT, AIGHT UP, APPROACH TJUCTION NEXT TO LAVERNA HOSPITAL, DNTINUE STRAIGHT APPROACH ROBOT, TURN LEFT AT THE DNE STREET AT LITTLE EGERTON, STOP AT 07:15AM, DROP OFF 5 DACH CIRCLE, JOIN FRANCIS ROAD, TURN LEFT TO HAASDAS, AT 5 ROAD, APPROACH CIRCLE, TURN LEFT ONTO RUBY GAILEY MONUMENT-BRIMARY SCHOOL STOP AT 07:15AM, DROP OFF 2 RAIGHT DOWN, APPROACH CIRCLE, TURN LEFT ONTO RUBY GAILEY MONUMENT-BRIMARY SCHOOL STOP AT 07:15AM, DROP OFF 2 RAIGHT JOIN SHEPSTONE ROAD, APPROACH 4-WAY STOP, TURN PAT 07:25AM, DROP OFF 6 CHILDREN DRIVE OUT OF MKHAMBA IGHT TURN LEFT ONTO HYDE ROAD TURN RIGHT TO AIGHT JOIN SHEPSTONE ROAD, APPROACH 4-WAY STOP, TURN PAT 07:25AM, DROP OFF 6 CHILDREN DRIVE OUT OF MKHAMBA IGHT TURN LEFT ONTO HYDE ROAD TURN RIGHT JOIN FAIRLOUGH RN RIGHT ONTO 43 JASMYN ROAD STOP AT FIRST S

		transport Department: Transport Province of KwaZulu-Natal		GAZETTE LGKZNG46-2023-FEB REGION: ALL
1)	Application Nur	mber: APP0150273	2)	Gazette Number: LGKZNG46-2023-FEB
3)	Applicant: N XA ID NO. 8612170 Association: DO		4)	Applicant Address: PO BOX 538 SHAKASKRAAL 4430
5)	Existing Licenc ID NO. NOT APP	e Holder: NOT APPLICABLE PLICABLE	6)	Existing Licence Holder Address: NOT APPLICABLE
7)	Type of applica	tion: NEW OPERATING LICENCE	8)	Operating Licence Number: NOTAVAILABLE
9)	Vehicle Type: N	IINIBUS	10)	1 X 14 (SEATED) + 0 (STANDING)
11)	Region: ILEMBE	Ξ		
12.1	BALLITO VIA SH FROM BALLITO UMHLALI,SHAK	0047557 - SHAKASKRAAL - TONGAAT IAKASKRAAL TO TONGAAT BUSINESS PARK TAXI RANK (PICK UP PASSENGERS) JC AHEAD, COMPENSATION AND FRASERS AND DROPPING SERS,SHAKASHEAD, COMPENSATION, UMHLALI, SHAKA	OFF IN TOW	N CENTRE AT TONGAAT TAXI RANK AND RETURN ALONG SAME
12.2	FROM BALLITO OCEAN DRIVE, TOWNSHIP,GLE	SHEFFIELD DRIVE, MR474, N2 TO SHAKA'S HEAD, R102, UN	MHLALI VILLA	LIITO DRIVE, COMPENSATION BEACH ROAD, DOLPHIN CRESCENT, IGE,R102 TO SHAKA KRAAL, NKOBONGO 2 TO STANGER TOWN CENTRE AND RETURN ALONG SAME ROUTE
12.3	FROM BALLITO BALLITO DRIVE			AN DRIVE, DOLPHIN CRESCENT, COMPENSATION BEACH ROAD, N HIGHWAY TO TONGAAT TOWN CENTRE FOR DROP OFF AND
12.4	FROM BALLITO	0047561 - BALLITO TO DURBAN BUSINESS PARK TAXI RANK,PICK UP,ALONG M4 SOUTH O BALLITO BUSINESS PARK.	I,ZIMBALI (PI	CK UP) TO DURBAN CITY CENTRE PICK UP AND RETURN ALONG
12.5			WA ROAD,R3	4, TO "A" TAXI RANK DROPPING OFF ONLY AND RETURN EMPTY TO
12.6	2206LS2206LS0	0047564 - BALLITO TO DRIEFONTEIN		
		BUSINESS PARK TAXI RANK, PICK UP,SHAKASKRAAL T/ O BALLITO BUSINESS PARK TAXI RANK.	AXI RANK TO	DRIEFONTEIN (DROP OFF AND PICK UP) AND RETURN ALONG
12.7	FROM BALLITO	0047565 - BALLITO TO GLENDALE BUSINESS PARK,PICKING UP AND DROPPING OFF ALO! 3 SAME ROUTE TO BALLITO BUSINESS PARK PICKING U	NG N2, SHAK IP & DROPPII	ASHEAD, UMHLALI, BHIDAKHONA PRIMARY, GLENDALE SAPS AND NG OFF ALONG THE ROAD.

		transport		GAZETTE
24		Transport		LGKZNG46-2023-FEB
~		Province of KwaZulu-Natal		REGION: ALL
1)	Application Nun	nber: APP0150275	2)	Gazette Number: LGKZNG46-2023-FEB
3)	Applicant: EV D ID NO. 92051259 Association: DC		4)	Applicant Address: HOUSE NO 52 SIVELOAKS GLEDHOW STANGER 4450
5)	Existing Licence ID NO. NOT APP	e Holder: NOT APPLICABLE LICABLE	6)	Existing Licence Holder Address: NOT APPLICABLE
7)	Type of applicat	ion: NEW OPERATING LICENCE	8)	Operating Licence Number: NOTAVAILABLE
9)	Vehicle Type: M	INIBUS	10)	1 X 15 (SEATED) + 0 (STANDING)
11)	Region: ILEMBE			
12.1	BALLITO VIA SH FROM BALLITO I UMHLALI,SHAKA	1047557 - SHAKASKRAAL - TONGAAT AKASKRAAL TO TONGAAT BUSINESS PARK TAXI RANK (PICK UP PASSENGERS) HIEAD,COMPENSATION AND FRASERS AND DROPPI SERS,SHAKASHEAD,COMPENSATION ,UMHLALI, SHAI	NG OFF IN TOW	N CENTRE AT TONGAAT TAXI RANK AND RETURN ALONG SAME
12.2	FROM BALLITO I OCEAN DRIVE, S TOWNSHIP,GLE	SHEFFIELD DRIVE, MR474, N2 TO SHAKA'S HEAD, R102	UMHLALI VILLA	LIITO DRIVE, COMPENSATION BEACH ROAD, DOLPHIN CRESCENT, GE,R102 TO SHAKA KRAAL, NKOBONGO 2 TO STANGER TOWN CENTRE AND RETURN ALONG SAME ROUTE
12.3	FROM BALLITO I BALLITO DRIVE,			N DRIVE, DOLPHIN CRESCENT, COMPENSATION BEACH ROAD, I HIGHWAY TO TONGAAT TOWN CENTRE FOR DROP OFF AND
12.4	FROM BALLITO)047561 - BALLITO TO DURBAN BUSINESS PARK TAXI RANK,PICK UP,ALONG M4 SOU D BALLITO BUSINESS PARK.	Th,Zimbali (Pic	CK UP) TO DURBAN CITY CENTRE PICK UP AND RETURN ALONG
12.5			TAWA ROAD,R34	4, TO "A" TAXI RANK DROPPING OFF ONLY AND RETURN EMPTY TO
12.6	2206LS2206LS00	0047564 - BALLITO TO DRIEFONTEIN		
		BUSINESS PARK TAXI RANK, PICK UP,SHAKASKRAAL D BALLITO BUSINESS PARK TAXI RANK.	TAXI RANK TO	DRIEFONTEIN (DROP OFF AND PICK UP) AND RETURN ALONG
12.7	FROM BALLITO	1047565 - BALLITO TO GLENDALE BUSINESS PARK,PICKING UP AND DROPPING OFF AL SAME ROUTE TO BALLITO BUSINESS PARK PICKING	ONG N2, SHAKA	ASHEAD, UMHLALI, BHIDAKHONA PRIMARY, GLENDALE SAPS AND IG OFF ALONG THE ROAD.

	transport Department: Transport Province of KwaZulu-Natal		GAZETTE LGKZNG46-2023-FEB REGION: ALL
1)	Application Number: APP0150383	2)	Gazette Number: LGKZNG46-2023-FEB
3)	Applicant: SN NYAWOZA ID NO. 8309105417080 Association: NOT AVAILABLE	4)	Applicant Address: WARD 21 MURCHISON LOCATION MTENGWANE AREA 4240
5)	Existing Licence Holder: NOT APPLICABLE ID NO. NOT APPLICABLE	6)	Existing Licence Holder Address: NOT APPLICABLE
7)	Type of application: NEW OPERATING LICENCE	8)	Operating Licence Number: NOTAVAILABLE
9)	Vehicle Type: MOTORCAR	10)	1 X 4 (SEATED) + 0 (STANDING)
11)	Region: UGU-OGWINI		
12.1	KZPRERC2841473 - FROM PORT SHEPSTONE CBD TO POINTS W	ITHIN THE RADIUS	OF 50KM AND RETURN.

	transport Department: Transport Province of KwaZulu-Natal		GAZETTE LGKZNG46-2023-FEB REGION: ALL	
1)	Application Number: APP0150389	2)	Gazette Number: LGKZNG46-2023-FEB	
3)	Applicant: SA MAGUBANE ID NO. 8207065774088 Association: ESTCOURT DISTRICT TAXI ASSOCIATION	4)	Applicant Address: P.O BOX 55147 ESTCOURT 3310	
5)	Existing Licence Holder: NOT APPLICABLE ID NO. NOT APPLICABLE	6)	Existing Licence Holder Address: NOT APPLICABLE	
7)	Type of application: NEW OPERATING LICENCE	8)	Operating Licence Number: NOTAVAILABLE	
9)	Vehicle Type: MINIBUS	10)	1 X 15 (SEATED) + 0 (STANDING)	
11)	Region: UTHUKELA			
12.1	2202EK2202EN00050211 - WEMBEZI TO ESCOURT			
	FROM APPROVED TAXI RANK IN WEMBEZI TO APPROVED TAXI RANK IN ESCOURT AND WEMBEZI RANK, INTO LONGHOMES, MAHHASHINI, KHWEZI, V. Q. DEPO, FIVE ROOM, NKWEZELA, TURN LEFT TO LOCKSLOY, NEWLANDS, LOADING AND OFFLOADING AND TURN INTO C SECTION LOADING AND OFFLOADING TURN RIGHT INTO P29 NTABAMHLOPHE ROAD INTO MARTIN ROAD, HELLET ROAD, CONNOR STREET AND TURN LEFT INTO ALEXANDR/ STREET INTO TAXI RANK, OFFLOADING AND LOADING AND RETURN ALONG THE FORWARD ROUTE IN REVERSE.			
	ALTERNATIVE ROUTE			
	FROM P29 NTABAMHLOPHE ROAD, INTO HARRY MILLER ROAD, SUBWA ALEXANDRA STREET INTO TAXI RANK. OFFLOADING, LOADING AND RE			
	SETTING DOWN AND PICKING UP PASSENGERS:			
	1. BACON FACTORY ROAD R103 INTO CONNOR STREET INTO ALEXAND 2. NARROWTEX INTO LOSKOP ROAD. 3. MASONITE INTO BROMCLIFFE ROAD. 4. MASONITE INTO BANK ROAD. 5. MOSAIC INTO BANK ROAD.	RA STREET	INTO TAXI RANK.	
12.2	2202EN2202DR10050199 - HLATHIKHULU TO MOOI RIVER			
	FROM HLATHIKHULU TAXI RANK, INTO P169, PROCEED TO P1-7, INTO K ROUTE IN REVERSE.	. P. X. 0088 I	MOOI RIVER TAXI RANK AND RETURN ALONG THE FORWARD	
12.3	2202EN2202EN00050177 - CHARTER: FROM ESTCOURT TAXI RANK TO P PASSENGERS EN ROUTE.	OINT WITHI	N THE PROVINCE KZN ONLY. NO PICKING OR SETTING DOWN OF	
12.4	2202EN2202EN00050181 - CORNFIELDS TO ESCOURT FROM APPROVED TAXI RANK IN CORNFIELDS ALONG D489 LEFT INTO F ALEXANDRA STREET TO APPROVED TAXI RANK IN ALEXANDRA STREET RESTRICTION NUMBER 5, PICKING UP AND SETTING DOWN ENROUTE).	T AND RETU		
	ALTERNATIVE ROUTE. FROM APPROVED TAXI RANK IN FRERE, TURN RIGHT INTO R103, INTO LORNE STREET, INTO HARDING STREET, TURN INTO ALEXANDRA STREET INTO APPROVED TAXI RANK IN ALEXANDRA STREET AND RETURN ALONG FORWARD ROUTE IN REVERSE. SETTING DOWN AND PICKING UP PASSENGERS. 1. BACON FACTORY ROAD R103 INTO CONNOR STREET INTO ALEXANDRA STREET INTO TAXI RANK. 2. NARROWTEX INTO LOSKOP ROAD. 3. MASONITE INTO BROOMCLIFFE ROAD. 4. MASONITE INTO BANK ROAD.			
12.5	2202EN2202EN00050182 - DUTCH GOODHOME - ESTCOURT FROM APPROVED TAXI RANK IN D1246, DUTCH GOODHOME TURN RIGHT TO P29 LOADING TOWARDS ESCOURT PASS UMTSHEZI HIGH SCHOOL, PROCEED ALONG P29 OFFLOADING, PASS SHAYAMOYA, NEWLANDS, LOCKSLOY, WEMBEZI TOWNSHIP ALONG P29 INTO MARTIN ROAD, HELLET ROAD, RICHMOND ROAD, CONNOR STREET, TURN LEFT TO ALEXANDRA STREET INTO TAXI RANK OFFLOAD AND LOAD AND RETURN ALONG FORWARD ROUTE IN REVERSE.			
	ALTERNATIVE ROUTE FROM P29 INTO HARRY MILLER ROAD, ALBERT STREET, INTO PHILLIP S	TREET AN	D ALONG ALEXANDRA STREET, INTO TAXI RANK.	
12.6	2202EN2202EN00050183 - ESTCOURT TO MABHALONINI FROM APPROVED TAXI RANK IN MABHALONINI, INTO AND ALONG R103, STREET, INTO ALEXANDRA STREET, INTO ALEXANDRA STREET TAXI RA	INTO DRUM	IMOND ROAD, LEFT INTO ALBERT STREET, RIGHT INTO PHILLIP	
12.7	2202EN2202EN00050184 - ESIGODLWENI TO ESTCOURT FROM APPROVED TAXI RANK IN ESIGODLWENI, INTO R17, INTO AND AL STREET, INTO ALEXANDRA TAXI RANK AND RETURN ALONG FORWARD			

		transport		GAZETTE
2		Department:		
		Transport		
	Statutene Stat	Province of KwaZulu-Natal		REGION: ALL
12.8	2202EN2202EN0	00050198 - HLATHIKHULU TO ESCOURT		
	POLICE STATIO	N, TURN TO P29 LOADING ALONG THE ROU	JTE UP DUTCH GOODHOME, OFFLOADING O	IG P28-9 VIA NHLALAKAHLE NTABAMHLOPHE NLY ALONG P29 INTO MARTIN ROAD, HELLET COURT AND RETURN ALONG FORWARD ROUTE
	FROM APPROVI	ED TAXI RANK IN HLATHIKHULU P170, INTO REET RANK ESCOURT, DIRECT AND RETU) R103, INTO DRUMMOND ROAD, INTO ALBER RN .	T STREET INTO HARDING STREET, INTO
	FROM APPROVI	ED TAXI RANK IN HLATHIKHULU P171 INTO IDRA STREET INTO TAXI RANK ESCOURT A		VAY ROAD, ALBERT STREET, PHILLIP STREET,
	FROM APPROV	ED TAXI RANK IN HLATHIKHULU INTO P28 J ′ ROAD, INTO ALBERT STREET, PHILLIP STI	IOIN P379, PASSING KWADLAMINI, KWANDAB REET, ALEXANDRA STREET, INTO TAXI RANK	A, JOIN P29, PROCEED TO HARRY MILLER ESCOURT. OFFLOADING, LOADING AND
	SETTING DOWN	AND PICKING UP PASSENGERS:		
	2. NARROWTEX 3. MASONITE IN	ORY ROAD R103 INTO CONNOR STREET IN INTO LOSKOP ROAD; TO BROOMCLIFFE ROAD; TO BANK ROAD; AND 9 BANK ROAD.	ITO ALEXANDRA STREET INTO TAXI RANK.	
12.9	2202EN2202EN0	00050200 - ESCOURT TO HOSPITAL.		
			EET, LEFT INTO ALBERT STREET, RIGHT INT 33, INTO LORNE STREET, INTO HARDING STR	O DRUMMOND ROAD, INTO LORNE STREET EET, INTO ALEXANDRA STREET INTO THE TAXI
	OR			
		RANK INTO ALEXANDRA STREET, LEFT INT ITE IN REVERSE.	TO HARDING STREET, INTO THE R103 AND PP	ROCEED TO COLITA AND RETURN ALONG THE
12.10	2202EN2202EN0	00050201 - ESCOURT HOSTEL TO ESCOURT	Г	
	DRUMMOND RC			BERT STREET, INTO EXTENSION ROAD, INTO D THE HOSTEL TAXI RANK AND RETURN ALONG
12.11	FROM APPROVI	E ROAD, OFFLOADING ONLY, PASS SHAYA	LOADING AND OFFLOADING INTO EMTSHEZI MOYA, NEWLANDS, LOCKSLOY AND WEMBE EXANDRA STREET INTO TAXI RANK AND RET	ZI, INTO MARTIN ROAD, HELLET ROAD,
		HARRY MILLER ROAD, SUBWAY ROAD, AL OADING AND RETURN.	BERT STREET, PHILLIP STREET, ALONG ALE	XANDRA STREET INTO TAXI RANK
	OFFLOADING, L	OADING AND RETURN.	BERT STREET, PHILLIP STREET, ALONG ALE	XANDRA STREET INTO TAXI RANK
12.12	FROM MHUBHE AND TURN RIGH TURN LEFT INTO FROM MHUBHE	HT INTO P29 NTABAMHLOPHE ROAD, OFFL O ALEXANDRA STREET INTO TAXI RANK AN NI ALONG P17, DALTON, LOADING AND OFI	OADING, INTO MARTIN ROAD, HELLET ROAD ND RETURN ALONG THE FORWARD ROUTE IN FLOADING ALONG THE WAY, PASS GREYSTO	NREVERSE.
		HARRY MILLER ROAD, RIGHT INTO SUBW. THE TAXI RANK AND RETURN.	AY ROAD, RIGHT INTO ALBERT STREET, LEF	T INTO PHILLIP STREET, INTO ALEXANDRA
	FROM P29. INTO AND RETURN.) HARY MILLER ROAD, INTO SUBWAY ROAI	D,INTO ALBERT STREET INTO PHILLIPS STRE	ET INTO ALEXANDRA STREET INTO TAXI RANK
12.13	2202EN2202EN0	00050205 - MDWEBU TO ESCOURT		
	LOCHSLOY, WE		IG D1382, LEFT INTO P29, PASS EMTSHEZI HI D, RICHMOND ROAD, CONNOR STREET, LEFT	GH SCHOOL, SHAYAMOYA, NEWLANDS, INTO ALEXANDRA STREET, INTO TAXI RANK
12.14	2202EN2202EN0	00050206 - PHAPHAKHULU TO ESCOURT		
	LOADING AND C	OFFLOADING AND TURN RIGHT INTO R74, II	GITTARIUS AVENUE, PHAPHAKHULU INTO R7 NTO R103, INTO LORNE STREET, INTO HARD LOADING AND RETURN ALONG THE FORWA	

		transport	GAZETTE		
- Ch		Department:	LGKZNG46-2023-FEB		
- 2		Transport	REGION: ALL		
	Skill	Province of KwaZulu-Natal	REGION. ALL		
12.15	2202EN2202EN0	0050207 - SHAYAMOYA TO ESCOURT.			
	LOADING AND C	FFLOADING, PASS SHAYAMOYA, NEWLANDS, LOCHS) SHAYAMOYA A, INTO SHAYAMOYA B , RIGHT INTO P29, NTABAMHLOPHE ROAD, LOY, WEMBEZI, OFFLOADING ONLY, . STREET, INTO ALEXANDRA STREET INTO THE TAXI RANK. OFFLOADING,		
	ALTERNATIVE R	OUTE			
		HARRY MILLER ROAD, SUBWAY ROAD, ALBERT STREE THE FORWARD ROUTE IN REVERSE.	ET, ALONG ALEXANDRA STREET INTO THE TAXI RANK AND		
	SETTING DOWN	AND PICKING UP PASSENGERS:			
		RY ROAD R103 INTO CONNOR STREET INTO ALEXAND	DRA		
		INTO LOSKOP ROAD. O BROOMCLIFFE ROAD. O BANK ROAD.			
12.16	FROM APPROVE SCHOOL, INTO HELLET ROAD, F	P29, NTABAMHLOPHE ROAD, OFFLOADING ONLY PASS	VINI SCHOOL, A 1416, LOADING AND OFFLOADING INTO EMTSHEZI HIGH S SHAYAMOYA, NEWLANDS, LOCKSLOY, WEMBEZI INTO A MARTIN ROAD, INTO ALEXANDRA STREET INTO THE TAXI RANK, OFFLOADING AND LOADING		
	ALTERNATIVE FROM P29 INTO AND RETURN.	HARRY MILLER ROAD, SUBWAY ROAD, ALBERT STREI	ET ALONG ALEXANDRA STREET, INTO THE TAXI RANK, OFFLOADING, LOADING		
12.17	2202EN2202EN0	0050210 - SOBABILI TO ESCOURT			
	FROM APPROVED TAXI RANK IN SOBABILI, INTO AND ALONG D1241, LEFT INTO P29 NTABAMHLOPHE ROAD LOADING AND OFFLOADING. PASS EMTSHEZI HIGH SCHOOL, SHAYAMOYA, NEWLANDS, LOCHSLOY, WEMBEZI INTO MARTIN ROAD, HELLET ROAD, RICHMOND ROAD, CONNOR STREET, TURN LEFT INTO ALEXANDRA STREET INTO THE TAXI RANK AND RETURN ALONG THE FORWARD ROUTE IN REVERSE.				
	ALTRERANTIVE	ROUTE			
	FROM P29 INTO HARRY MILLER ROAD, SUBWAY ROAD, ALBERT STREET, PHILLIP STREET ALONG ALEXANDRA STREET INTO THE TAXI RANK AND RETURN.				
	SETTING DOWN	AND PICKING UP PASSENGERS:			
	STREET INTO 1 2.NARROWTEX	INTO LOSKOP ROAD. O BROOMCLIFFE ROAD. O BANK ROAD.	DRA		
12.18	FROM APPROVE WAY. UP TO WE	0050215 - ESTCOURT TO ZWELISHA: ED TAXI RANK IN ZWELITSHA LOCATION AND TURN LEI MBEZI, PROCEED ALONG P29, INTO MARTIN ROAD, HI XXI RANK AND RETURN ALONG THE FORWARD ROUTE	FT INTO P29 NTABAMHLOPHE ROAD LOADING AND OFFLOADING ALONG THE ELLET ROAD, RICHMOND ROAD, CONNOR STREET ,TURN INTO ALEXANDRA IN REVERSE.		
12.19	FROM APPROVE STREET, LEFT II ROAD, PROCEE REVERSE ROUT ALTERNATIVE B FROM KHWEZI U	NTO ALBERT STREET DROP/PICK ALONG LEFT LORNE D STRAIGHT THEN RIGHT UNNAMED ROAD TO KHWEZ 'ES TO ESTCOURT TAXI RANK. ACKWARD ROUTE: JNNMAED ROADS WITH PASSENGERS INTO LEFT KEM	N RIGHT INTO ALEXANDRA STREET CROSSING ROBOTS TURN RIGHT PATERSON STREET CROSSING THE BRIDGE DROP/PICK PROCEED, TURN LEFT KEMPS II DROPPING OFF PASSENGERS AND PICKING UP PASSENGERS ALONG ROAD IN IPS ROAD, TURN RIGHT R103 CROSSING THE BRIDGE BECOMES LORNE STREET 2 STREET THEN RIGHT INTO APPROVED TAXI RANK IN ESTCOURT		

		transport Department: Transport Province of KwaZulu-Natal		GAZETTE LGKZNG46-2023-FEB REGION: ALL
1)	Application Nun	nber: APP0150393	2)	Gazette Number: LGKZNG46-2023-FEB
3)	Applicant: SZ KI ID NO. 63102454 Association: QC		4)	Applicant Address: P.O BOX 261 UMZINTO 4200
5)	Existing Licence ID NO. NOT APP	e Holder: NOT APPLICABLE PLICABLE	6)	Existing Licence Holder Address: NOT APPLICABLE
7)	Type of applicat	ion: NEW OPERATING LICENCE	8)	Operating Licence Number: NOTAVAILABLE
9)	Vehicle Type: M		10)	1 X 15 (SEATED) + 0 (STANDING)
11)	Region: UGU-O			
12.1	22066V2206LS10	0056319 - UMZINTO TO QOLOQOLO		
		ED TAXI RANK LOAD AND PROCEED WITH P197	AND PROCEED WITH	H P75 TO QOLOQOLO LOCATION.
12.2		0056323 - PORT SHEPSTONE TO QOLOQOLO		
40.0			PROCEED SPOFU R	OAD TO LELLAS DRIFT 5 TO QOLOQOLO LOCATION.
12.3			TO LELLOS DOVE -	
12.4		ED TAXI RANK LOAD AND PROCEED WITH D955 0056318 - EMADUNGENI TO DURBAN.	TO LELLOS DRIFT 5	PROCEED WITH D955 TO HELLOS TO UMZINTO TAXI RANK.
12.4	FROM EMADUNO TAXI RANK DRO ISIPINGO THROI	GENI PICK UP PROCEED WITHI UMGAI ROAD P P OFF ONLY PROCEED WITH P22 PROCEED W JGH JOYNER ROAD PROCEED WITH M35 DROF	ITH P23 ROAD VIA SO P OFF ONLY PROCEE	TH ROAD P75 PICK UP PROCEED WITH ROAD P197 VIA UMZINTO COTBURGH DROP OFF ONLY PROCEED WITH N2 FREEWAY VIA ED WITH M35 DROP OFF ONLY PROCEED WITH PROSPECTON ROAD RBAN RANK DROP OFF AND LOAD BACK TO EMADUNGENI.
12.5		0056320 - DURBAN TO QOLOQOLO.		
	FROM APPROVE	TAXI RANK LOAD AND PROCEED WITH M4 PR	OCEED WITH N2 SOU	JTH AND PROCEED WITH P197 TO P75 AND QOLOQOLO GET TO
12.6	2206LS2206LS00	0056322 - TURTON TO QOLOQOLO.		
	FROM APPROVE	ED TAXI RANK LOAD AND PROCEED TO SPOFU	ROAD PROCEED WI	TH LELLOS DRIFT 5 TO QOLOQOLO LOCATION.
12.7	FROM APPROVE			M4 PROCEED N2 SOUTH AND PROCEED WITH P197 TO P75 AND
12.8		LELLOS DRIFT 5 TO D955 TO NOMOYI LOCATIO 0056325 - DURBAN TO EMADUNGENI	N.	
12.0	FROM APPROVE		ROCEED WITH N2 SC	DUTH PROCEED WITH P197 TO P75 PROCEED WITH UMGAI ROAD
12.9		0056328 - DADENI TO DURBAN		
		ED TAXI RANK LOAD AND PROCEED WITH D955	PROCEED LELLOS I	DRIFT TO P75 PROCEED WITH N2 NORTH PROCEED WITH M4
12.10		0056329 - HYMAN TO TURTON		
	FROM APPROVE	ED TAXI LOAD PROCEED WITH LELLOS DRIFT 5	PROCEEWD WITH S	POFU ROAD TO TURTON LOCATION.
12.11	_	0056330 - LELLOS DRIFT TO TURTON		
		ED TAXI RANK LOAD PROCEED WITH LELLOS D	RIFT 5 TO SPOFU RO	DAD PROCEED TO TURTON LOCATION.
12.12	FROM APPROVE		IFT 5 PROCEED WITH	H D955 BHOBHWENI LOATION PROCEED TO R102 PROCEED WITH
12.13		ROCEED WITH M4 TO WARWICK TAXI RANK. 0056332 - EMADUNGENI TO UMGOHA		
			UNGENI ROAD PROC	EED WITH P75 TO P197 PROCEED TO UMHOHA TAXI RANK.
12.14	2206LS2206SH10	0056326 - QOLOQOLO TO SCOTTBURGH		
	TAXI RANK.		UP PROCEED WITH F	P197VIA UMZINTO PROCEED WITH P22 TO P23 TO SCOTTBURGH
12.15	2206SH2206LS1	0056327 - SCOTTBURGH TO QOLOQOLO		
12.16		ED TAXI TRANK LOAD PROCEED WITH P23 TO F 0055990 - QOLOQOLO TO UMZINTO.	P22 PROCEED WITH I	P197 TO P75 TO QOLOQOLO LOACTION.
12.10				
12.17		LO TAXI RANK PICK UP AND PROCEED WITH R 0055993 - QOLOQOLO TO PORT SHEPSTONE	UAD P75 JOINING UN	IZINTO TAXI KANK DIRECT AND RETURN.
				PICK UP AND PROCEED WITH SPOFU ROAD PICK UP AND
		R102 DIRECT TO PORT SHEPSTONE RANK AN		

		transport Department: Transport Province of KwaZulu-Natal	GAZETTE LGKZNG46-2023-FEB REGION: ALL
12.18	2209WC2206LS0	0055991 - QOLOQOLO TO DURBAN.	
	OFF ONLY PROC OFF ONLY PROC	EED TO M35 ROAD DROP OFF ONLY PRO EED TO R102 DROP OFF ONLY PROCEED	TH P197 ROAD, FROM P19 TO N2 FREEWAY PROCEEDING TO DURBAN JOYNER ROAD DROP CEED WITH PROSPECTON ROAD JOINING OLD MAIN ROAD ISIPINGO JOINING M35 DROP WITH HIMALAYA ROAD DROP OFF ONLY PROCEED TO M4 FREEWAY TO DURBAN RANK IN CK TO N2 DIRECT AND RETURN TO KWA QOLOQOLO.
12.19	2209WC2206LS0	0055995 - NOMOYI TO DURBAN	
	PICK UP AND PR RANK DROP OFF WITH M35 DROP	OCEED WITH ROAD P197 INTO UMZINTO ONLY PROCEED WITH N2 FREEWAY INT	255 ROAD PICK UP PROCEED WITH LELLOS DRIFT 5 PICK UP A PROCEED WITH ROAD P75 TAXI RANK, DROP OFF ONLY WITH ROAD P22 JOIN P23 ROAD INTO SCOTTBURGH TAXI D ISIPINGO DROP OFF ONLY, PROCEED WITH JOYNER ROADE DROP OFF ONLY PROCEED WITH RANA ROAD DROP OFF ONLY PROCEED WITH M35 DROP OFF ONLY CROSS PROCEED.
12.20	2209WC2209WC	00055992 - QOLOQOLO TO TURTON	
		O PROCEED WITH P75 PICK UP AND PRC IK AND LOAD BACK TO QOLOQOLO.	CEED WITH LELLOS DRIFT 5 PICK UP PROCEED WITH SPOFU ROAD PICK UP AND PROCEED

	transport Department: Transport Province of KwaZulu-Natal		GAZETTE LGKZNG46-2023-FEB REGION: ALL
1)	Application Number: APP0150408	2)	Gazette Number: LGKZNG46-2023-FEB
3)	Applicant: D NGCOBO ID NO. 9608276257087 Association: NOT AVAILABLE	4)	Applicant Address: PO BOX 1606 MARGATE 4275
5)	Existing Licence Holder: NOT APPLICABLE ID NO. NOT APPLICABLE	6)	Existing Licence Holder Address: NOT APPLICABLE
7)	Type of application: NEW OPERATING LICENCE	8)	Operating Licence Number: NOTAVAILABLE
9)	Vehicle Type: MINIBUS	10)	1 X 15 (SEATED) + 0 (STANDING)
11)	Region: UGU-OGWINI		
12.1	K2PRERC2902233 - SCHOLARS AND THEIR PERSONAL EFFECTS: NGCOBO'S RESIDENCE, GCILIMA LOCATION TO THERE IS NO PLACE LI MY ROUTES STARTS FROM HOME NGCOBO'S RESIDENCE AT GCILIMA DIRECTION UNTIL I APPROACH PHATHWA HIGH SCHOOL ALONG P732 RESIDENCE I PICK UP LINDANI DANCA AND GO BACK TO MAIN ROAD P SCHOOL ALONG P732 MAIN ROAD THEN I PICK UP VANESSA MBALI AT NCANE AT NCANE'S RESIDENCE WHICH IS NEXT TO MBAL'S RESIDENC WHILUMAYO AND THUBELIHLE NHLUMAYO AND PROCEED ALONG GCIL MWEN'S RESIDENCE WHICH IS LOCATED NEAR THOKOTHE SPORTS - MAIN ROAD THEN TURN RIGHT ON D203 BHOKODISA ROAD THEN REAK TO NGCUNGAMA'S RESIDENCE WHICH IS A NEIGHBOUR OF ZULU'S RE PROCEED ON D203 BHOKODISA ROAD UNTIL I APPROACH ZTYAWA TU RESIDENCE AND NGCUNGAMA'S RESIDENCE WHERE I PICK UP ENHLE AROUND GOING BACK TO P732 GCILIMA MAIN ROAD, TURN RIGHT ON I GCILIMA MAIN ROAD UNTLI I REACH SOUTH BROOM THEN JOIN R61 TC TURN RIGHT ALFORD ROAD TOWARDS RAMSGATE TOWN, TURN LEFT WARTSKI DRIVE THEN TURN RIGHT ON WARTSKI DRIVE TOWARDS MAGAT TURN RIGHT ON HUMPHRIES STREET THEN DROP OFF AT MARGATE M LEFT ON LILY ROAD THEN TURN RIGHT ON VAR STREET THEN DROP OFF AT MARGATE M LEFT ON LILY ROAD THEN TURN RIGHT ON SHEPSTONE AVENUE THEN LEFT ON LOUIS BOTHA AVENUE THEN TURN RIGHT ON VAN RIEBEECK OFF, I THEN JOIN VAN RIEBEECK STREET BACK TO LOUIS BOTHA AVENUE THEN DROP OFF AT THERE IS NO PLACE LIKE HOME CRECHE , THEN SCHOOL ON VAN RIEBEECK STREET THEN GOTO MARGATE MIDDLE S FROM SCHOOL GOING BACK TO DROP OFF AT HOME IN GCILIMA LOCA	LOCATION W GCILIMA MAI 732 GOING T MBALI'S RES CE. I THEN G IMA MAIN RC GROUND, I P CH ZULU'S R SIDENCE WH CK SHOP, OI S MBLL, BUSIS 732 GCILIM, CK SHOP, OI S MBLL, BUSIS 732 GCILIM, CK SHOP, OI S MBLL, BUSIS 732 GCILIM, T E XTENSIO MIDDLE SCHC N TURN LEFT S TREET PR NUE THEN TI 30 BACK TO ACE LIKE HOI SCHOOL ON H	VARD 07 JOIN MAIN ROAD P732 GOING TOWARDS IZINGOLWENI N ROAD, NEXT TO PHATHWA HIGH SCHOOL AT DANCA'S OWARDS MARGATE DIRECTION UNTIL I REACH GCILIMA PRIMARY IDENCE, I THEN PICK UP PHATHISWA NCANE AND NKOSANA 50 TO NHLUMAYO'S RESIDENCE TO PICK UP PHAKAMILE DAD P732 TOWARDS MARGATE DIRECTION UNTIL I REACH ICK UP SENAMILE MJWENI THEN PROCEED ALONG P732 GCILIMA ESIDENCE AND PICK UP SBONGOKUHLE ZULU, I THEN PROCEED HERE I PICK UP NTOKOZO AND SIPHESIHLE NGCUNGAMA PPOSITE ZTYAWA TUCK SHOP IS MBILI'S RESIDENCE, MKHUNGO'S SIWE MKHUNGO AND YANDISA NGCUNGAMA, I THEN TURN A MAIN ROAD TOWARDS MARGATE THEN PROCEED ON P732 GGATE, I THEN TAKE OFF-RAMP AT RAMSGATE OFF-RAMP THEN AL R620 ROAD TOWARDS MARGATE, TURN RIGHT JOINING EVELOPMENT CENTER AND DROP OFF AND THEN GO BACK TO N JOIN LAWENSKI DRIVE THEN TURN LEFT ON O REILLY ROAD AND DOL, PROCEED AND TURN RIGHT ON JOHNS ROAD THEN TURN ON LAWENSKI DRIVE THEN TURN LEFT ON O REILLY ROAD AND DOL, PROCEED AND TURN RIGHT ON JOHNS ROAD THEN TURN ON LAWENSKI DRIVE THEN TURN LEFT ON O REILLY ROAD AND DOL, PROCEED AND TURN RIGHT ON JOHNS ROAD THEN TURN ON LAWENSKI DRIVE THEN TURN RIGHT ON DENNIS ROAD LAWENSKI DRIVE TOWARDS MARGATE TONN AND ME CRECHE PICK UP POINT THEN GO TO HIBISCUS PRIMARY JUMPHRIES STREET THEN THEN SAME ROUTE AS IN THE MORNING

		transport Department: Transport Province of KwaZulu-Natal		GAZETTE LGKZNG46-2023-FEB REGION: ALL
1)	Application Num	ber: APP0150436	2)	Gazette Number: LGKZNG46-2023-FEB
3)	Applicant: TR MC ID NO. 700406533 Association: NO	31089	4)	Applicant Address: P O BOX 147 MOOI RIVER
5)	Existing Licence ID NO. NOT APPL	Holder: NOT APPLICABLE LICABLE	6)	3300 Existing Licence Holder Address: NOT APPLICABLE
7)	Type of application	on: NEW OPERATING LICENCE	8)	Operating Licence Number: NOTAVAILABLE
9)	Vehicle Type: ME	TERED TAXI	10)	1 X 0-8 (SEATED) + 0 (STANDING)
11)	Region: UMGUN	GUNDLOVU		
12.1		6 - STOCK LANE, MOOI RIVER TO POINTS WITHIN /ARDS THEREFROM AND RETURN.	I THE RADIOUS OF	50 (FITY) KILOMETRES WITHIN MOOI RIVER MPOFANA

		transport Department: Transport Province of KwaZulu-Natal		GAZETTE LGKZNG46-2023-FEB REGION: ALL	
1)	Application Nur	nber: APP0150440	2)	Gazette Number: LGKZNG46-2023-FEB	
3)	Applicant: TN K ID NO. 8111165 Association: M/		4)	Applicant Address: HOUSE NO 1664 SECTION 2 MADADENI 2951	
5)	Existing Licenc ID NO. 5602110	e Holder: HM KHUMALO 275086	6)	Existing Licence Holder Address: 1664 MADADENI SECTION2 NEWCASTLE KWAZULU-NATAL 2952	
7)	Type of applica LICENCE	tion: DECEASED TRANSFER AND NEW OPERATING	8)	Operating Licence Number: LGKZN0103000615	
9)	Vehicle Type: N	IINIBUS	10)	1 X 15 (SEATED) + 0 (STANDING)	
11)	Region: AMAJU	BA			
12.1	FROM MDAKAN NTENDEKA, HA		WAMATH	SHARPSTONE LAKE, KALVLAKTE, MBABANE, EMOYENI, HUKUZA JOIN N11 VIA EMMASOTSHENI ENTER ALLEN ST, TURN IT ENTER APPROVED NEWCASTLE TAXI RANK AND RETURN.	
12.2	FROM NEWCAS AT ALLEN STRE BLAAUBOSCH (BLOODRIVER E BEFORE ENTER	ET PROCEED STRAIGHT VIA ARBOR PARK SURBURB, TURN DSIZWENI TO UTRECHT, TURN RIGHT AT UTRECHT ROAD IN NTER R33 ROAD AND CROSS ROADS STRAIGHT VIA STILWA	LEFT N TERSEC TER BP EED STF	TREKKER STREET, TURN LEFT AT KIRKLAND STREET, TURN RIGHT 11 ROAD PROCEED STRAIGHT TURN RIGHT TO P483 ROAD, VIA TION ENTER R34 ROAD PROCEED STRAIGHT, TURN LEFT AT GARAGE ON ROAD TO VRYHEID, TURN RIGHT ACROSS ROADS RAIGHT VIA ULUNDI, VIA MELMOTH, TURN LEFT AT ENKWALINI TURN SAME ROUTE TO NEWCASTLE.	
12.3	FROM NEWCAS STREET, TURN INDUSTRIAL, TU	2202BQ22068T10055703 - NEWCASTLE TO PIETERMARITZBURG FROM NEWCASTLE APPROVED TAXI RANK PROCEED ACROSS TERMINUS STREET, ENTER VOORTREKKER STREET, TURN LEFT TO KIRKLAND STREET, TURN RIGHT ENTER ALLEN STREET, TURN LEFT TO N11, TURN LEFT TO HELPMEKKAR ROAD, TURN RIGHT TO PETERS ROAD THROUGH INDUSTRIAL, TURN RIGHT TO PETERS ROAD TURN RIGHT TO COLENSO ROAD, ROAD TURN RIGHT TO N3, TURN LEFT TO EAST STREET ENTER PIETERMARITZBURG APPROVED TAXI RANK. RETURN WITH THE SAME ROUTE TO NEWCASTLE.			
12.4	FROM NEWCST TURN RIGHT EN	ITER ALLEN STREET PROCEED STRAIGHT, TURN RIGHT TO) N11 PASS LADYSMITH INTO N3 DROP OFF HARRISMITH AN	N11 PAS	NTO VOORTREKKER STREET, TURN LEFT TO KIRKLAND STREET, SS LADYSMITH INTO N3 DROP OFF HARRISMITH AND STRAIGHT, EED TO QWAQWA TAXI RANK AND RETURN WITH PASSENGERS	
12.5	FROM NEWCAS			T TURN LEFT KIRKLAND STREET INTO ALLEN STREET LEFT INTO G ROAD LEFT INTO UNION LEFT TO VEREENING TAXI RANK AN	
12.6	FROM NEWCAS			LEFT KIRKLAND STRET INTO ALLEN STREET LEFT INTO R34 TURN 0 & GOLD STREET TO BETHLEHEM PROCEED TO WELKOM AND	
12.7	2202BQ2202BQ00055682 - MDAKANE TO NEWCASTLE. FROM MDAKANE APPROVED TAXI RANK JOIN P38 ROAD PICK AND DROP KILKEEL, MFUNDWENI, FAIBREEZE JOIN P296 JOKIS, SPRINGBOK, NAAS FARM, KWARAMLAN, MAFAHLAWANE, UBUHLEBOMZINYATHI, TOP RANK P296, 42 COMPLEX OFFLOADING AND LOADING AT ALL POINTS, NINE MILES JOIN P483, CAVAN FARM PICK AND DROP PROCEED TO KWAMATHUKUZA TURN RIGHT ASIPHEPHE DRIVE. ENTER INDUSTRIAL AREA PASS N11 JOIN ALBERT STREET, TURN LEFT KIRKLAND STREET, TURN RIGHT VOORTREKKER ST, TURN LEFT TERMINUS ST ENTER TAXI RANK AND RETURN TO SUTHERLAND ST, TURN LEFT YORK ST OR HOSPITAL ST AND TURN RIGHT ALLEN STREET. RESCTRICTIONS ? NO RESTRICTION TO AND FROM.				
12.8	FROM NEWCAS STREET, TURN ROAD, TURN RI	RIGHT ENTER ALLEN STREET PROCEED STRAIGHT, TURN R GHT COLENSO ROAD, TURN LEFT TO R103, TURN LEFT TO N	IGHT TO	N RIGHT AT VOORTREKKER STREET, TURN LEFT TO KIRKLAND D N11, TURN LEFT TO HELPMEKKAR, TURN RIGHT TO PETERS SEED TO MOOIRIVER TOLLGATE, MARIANHILL TOLLGATE, VIA ROAD AND OSBORN ROAD. RETURN WITH THE SAME ROUTE TO	
12.9	2202BQ2207WL	10055701 - NEWCSATLE TO PONGOLA.			
	FROM NEWCASTLE TAXI RANK PROCEED STRAIGHT ACROSS TERMINUS STREET INTO VOORTREKKER STREET, TURN LEFT AT KIRKLAND STREET TURN RIGHT AT ALLEN STREET (MAIN STREET) PROCEED STRAIGHT VIA ARBOR PARK SURBURB, TURN LEFT ENTER N11 ROAD, PROCEED STRAIGHT TURN RIGHT INTO R483 VIA OSIZWENI TO UTRECH, TURN RIGHT UTRECHT ROAD INTERSECTION ENTER R34 ROAD PROCEED STRAIGHT AT BLOODRIVER ROAD INTERSECTION ENTER R33 AND R34 PROCEED STRAIGHT VIA STILWATER BP GARAGE, TURN RIGHT AT CROSS-ROAD BEFORE REACHING VRYHEID PROCEED ON R34 VIA BHEKUZULU TOWNSHIP ENTER R69 ROAD, LOUWSBURG, TURN LEFT AT ROAD INTERSECTION ENTER R66 ROAD VIA MAGUDU, TURN LEFT ENTER N2 ROAD PROCEED STRAIGHT ENTER PONGOLA TAXI RANK, RETURN SAME ROUTE TO NEWCASTLE.				
12.10	2202BQ2202DH	10055702 - NEWCASTLE TO LADYSMITH.			
	STREET, TURN	TLE APPROVED TAXI RANK PROCEED ACROSS TERMINUS S RIGHT ENTER ALLEN STREET TURN RIGHT TO N11 JOIN CR/ THE SAME ROUTE TO NEWCASTLE.		ENTER VOORTREKKER STREET, TURN LEFT AT KIRKLAND V STREET, TURN LEFT ENTERLADYSMITH APPROVED TAXI RANK	

		transport Department: Transport Province of KwaZulu-Natal	GAZETTE LGKZNG46-2023-FEB REGION: ALL
12.11	2202BQ1205GJ1	0055707 - NEWCASTLE TO JOHANNESBURG	
	NEWCASTLE TO	D JOHANNESBURG / BARAGWANATH.	
	TURN LEFT TO A JOHANNESBUR STREET, TURN STREET TURN F	ALLEN STREET, TURN LEFT TO MEMEL ROAD FRO G. PROCEED WITH N3 LEFT INTO M2 WEST AND T RIGHT INTO END STREET INTO JEPPE STREET RI	TERNINUS STREET INTO VOORTREKKER STREET, TURN LEFT TO KIRKLAND STREET, OM MEMEL ROAD JOIN R34 AND THEN PROCEED UP TO N3 AND THEN RIGHT TO THEN OFF-RAMP LEFT INTO HARROW ROAD AND THEN LEFT INTO MOSELEY ROAD, IGHT INTO VONVEILEGH THEN LEFT INTO PLEIN STREET AND THEN TURN RISSIK RERS STREET LEFT INTO PARK CITY TAXI RANK. FROM N3 TURN LEFT INTO N12 SARAGWANATH RANK.
12.12	2202BQ2207WL	10055708 - NEWCASTLE TAXI RANK TO PIET RETI	EF.
	STREET, TURN DE KOCK STREE WAKKERSTROO	LEFT INTO ALLEN STREET PROCEED STRAIGHT, ET INTO R543, PROCEED STRAIGHT VIA VUKUZAI	I RIGHT AT VOORTREKKER STREET, PROCEED STRAIGHT TURN LEFT AT KIRKLAND TURN LEFT NEAR R T L OFFICE INTO N11 ROAD PROCEED STRAIGHT, TURN RIGHT AT (HE TOWNSHIP PROCEED ALONG R543 ENTER VAN REBEEK STREET AT D STREET PROCEED STRAIGHT TURN LEFT INTO WESTEND STREET ENTER E TO NEWCASTLE.
12.13	2202BQ81005G1	0055709 - NEWCASTLE TO ERMELO.	
		TLE TAXI RANK LEFT KIRKLAND LEFT ALLEN INT(TAXI TANK AND RETURN.	D N11 ERMELO TAXI RANK AND RETURN. NO LOADING AND OFFLOADING ALONG N11
12.14	2202BQ8203DN1	0055710 - NEWCASTLE TO STANDERTON.	
		TLE TAXI RANK LEFT VOORTREKKER STREET TU AXI RANK AND RETURN.	RN LEFT KIRKLAND STREET INTO ALLEN STREET LEFT N11 INTO R23 LEFT TO
12.15	2202BQ1203D51	0055711 - NEWCASTLE TO SPRINGS.	
		TLE TAXI RANK LEFT VOORTREKKER STREET TU PROCEED TO BULFOUR TURN LEFT NIGEL TO SP	RN LEFT KIRKLAND STREET INTO ALLEN STREET LEFT N11 INTO R23 LEFT TO RINGS TAXI RANK AND RETURN.
12.16	2202BS2202BQ0	0055826 - OSIZWENI TO KWA-MDAKANE.	
		II (TOP - RANK) P296 ROAD PASS UBUHLEBOMZIN FUNDWENI,KILKEEL TO APPROVED MDAKANE TA	NYATHI, MAFAHLAWANE, KWARMLAN, NAAS FARM, SPRINGBOK, JKIS JOIN P38 ROAD XI RANK. DIRECT AND RETURN.

		transport Department: Transport Province of KwaZulu-Natal		GAZETTE LGKZNG46-2023-FEB REGION: ALL		
1)	Application Nur	nber: APP0150446	2)	Gazette Number: LGKZNG46-2023-FEB		
3)	Applicant: RB D ID NO. 62080853 Association: NO		4)	Applicant Address: P.O. BOX 9 EMPANGENI		
5)	Existing Licenc ID NO. NOT APP	e Holder: NOT APPLICABLE PLICABLE	6)	3880 Existing Licence Holder Address: NOT APPLICABLE		
7)	Type of applica	tion: NEW OPERATING LICENCE	8)	Operating Licence Number: NOTAVAILABLE		
9)	Vehicle Type: N	IINIBUS	10)	1 X 14 (SEATED) + 0 (STANDING)		
11)	Region: KING C	ETSHWAYO				
12.1		0057779 - NGWELEZANE TO MATSHANA ZANE INTO AMANGWE HIGHWAY PROCEED TO D880	AND RETURN C	R TURN LEFT INTO MADLEBE ROAD AND RETURN.		
12.2	FROM NGWELE GELEIRGANG A OR RIGHT INTO	ND TURN INTO ALLUMINA ALLE TO CHACKLINE TURN	N RIGHT INTO GI	O MAIN ROAD R34 (JOHN ROSS HIGHWAY) TURN LEFT INTO UIDEN GRACHT TURN LEFT INTO BULLION BOULAVARD TURN LEFT RAND AND TURN RIGHT INTO R34 (MTUBA ROAD) TURN RIGHT		
12.3			OLD N2) R102 T	URN RIGHT INTO D1557 AND RETURN OR PROCEED TO		
12.4	FROM NGWELE	0057778 - NGWELEZANE TO NQUTSHINI ZANE INTO NGWELEZANE INTO THANDUYISE DRIVE HIGHWAY TURN RIGHT).	OR MANGOSUT	HU HIGHWAY TURN LEFT INTO D1557 AND RETURN (IF		
12.5	FROM NGWELE TANNER ROAD TURN RIGHT OX INTO UNION STI MAXWELL STRE BYPASS MR 166 MAXWELL STRE INTO SIGMA CR	2207XF2207XJ00052134 - NGWELEZANE TO EMPANGENI AND EMPANGENI RAIL FROM NGWELEZANE INTO NGWELEZANE ROAD TURN LEFT INTO TANNER ROAD AND TURN RIGHT INTO RANK B AND RETURN OR PROCEED TO TANNER ROAD AND TURN RIGHT THEN TURN LEFT INTO MAIN ROAD(ESHOWE ROAD) AND LEFT INTO RANK B AND RETURN OR PROCEED TO TURN RIGHT OXLAND ROAD TO MAXWELL ROAD AND TURN LEFT INTO LOT 63 OR PROCEED TO COMMERCIAL ROAD AND TURN RIGHT THEN LEFT INTO UNION STREET TO NPA (WAR MEMORIAL HOSPITAL) AND LEFT INTO UKHULA STREET TURN RIGHT INTO BIYELA STREET AND LEFT INTO MAXWELL STREET AND TURN LEFT INTO SMITH STREET AND RIGHT TO COMMERCIAL ROAD OR TURN LEFT INTO MAXWELL STREET AND TURN LEFT INTO SMITH STREET AND RIGHT TO COMMERCIAL ROAD OR TURN LEFT INTO GEMIN ROAD, AND TURN LEFT INTO MAXWELL STREET AND RETURN OR FROM NGWELEZANE ROAD TURN LEFT INTO DUNFORD ROAD AND TURN LEFT INTO GEMIN ROAD AND LEFT MAXWELL STREET AND RETURN OR FROM NGWELEZANE ROAD TURN LEFT INTO DUNFORD ROAD AND TURN LEFT INTO GEMIN ROAD AND LEFT INTO SIGMA CRESCENT PROCEED TO GEMIN ROAD TURN LEFT TO DUNFORD ROAD AND TURN RIGHT INTO SMULL. SWART AND LEFT INTO PRESIDENT SWART TURN RIGHT INTO DUNN ROAD AND LEFT RIGHT OF RRANGH AND LEFT INTO MAIN ROAD OR TURN LEFT INTO PRESIDENT SWART TURN RIGHT INTO DUNN ROAD AND LERN RIGHT INTO FRANK BULL.				
12.6		0052135 - NGWELEZANE TO KWADLANGWEZWA ZANE INTO NGWELEZANE ROAD TURN RIGHT INTO (OLD N3) R102 T	URN RIGHT INTO UNIVERSITY PARK AND RETURN.		
12.7	FROM APPROVI VILLAGE PICK A AND DROP TUR	ND DROP LEFT INTO INQE AVENUE PICK AND DROP	DAD PICK UP AN LEFT INTO INKA MAXWELL STRE	ID DROP OF LEFT INTO INKANYAMBA DRIVE AT UMHLATHUZE NYAMBA DRIVE TURN RIGHT INTO MR166 WESTERN BYPASS PICK EET DROP OFF TURN RIGHT INTO R34 ESHOWE ROAD TURN LEFT D DROP TO PRESIDENT SWART AND RETURN.		
12.8	2207XF2207XJ0	0181463 - ALTERNATIVE.				
	TURN RIGHT IN			NTO INQE AVENUE AT UMHLATHUZE VILLAGE PICK AND DROP ZANE ROAD PICK AND DROP TURN LEFT INTO TANNER ROAD TURN		
12.9	2207XF2207XJ0 ALTERNATIVE	0181464 - NGWELEZANE TO EMPANGENI AND EMPAN	NGENI RAIL			
				RN LEFT INTO PRESIDENT SWART PICK UP AND DROP TURN ELL STREET PICK AND DROP TURN LEFT INTO LOT 63 DROP OFF		
12.10	2207XF2207XJ0 ALTERNATIVE.	0181465 - NGWELEZANE TO EMPANGENI AND EMPAN	NGENI RAIL			
	HOSPITAL ROAI	D PICK AND DROP TURN LEFT INTO UNION STREET F WELL STREET TURN RIGHT INTO LOT 63 DROP OFF /	PICK AND DROP	IRN LEFT INTO PAUL AVENUE PICK AND DROP TURN LEFT INTO TURN RIGHT INTO COMMERCIAL ROAD PICK AND DROP TURN		
12.11	FROM APPROVI	10181466 - NGWELEZANE TO ISIGISI. ED TAXI RANK IN NGWELEZANE LEFT INTO EMANGW ID PICK AND DROP TURN LEFT INTO MADLEBE ROAD		URN LEFT MAKHOSONKE ROAD PICK AND DROP TURN RIGHT		
40.40						
12.12	FROM NGWELE INQE AVENUE F INKANYAMBA D STRAIGHT THEI TANNER ROAD	YICK AND DROP STRAIGHT AND CROSS INKANYAMBA RIVE AGAIN STRAIGHT INTO B33 PICK AND DROP CR Y TURN LEFT INTO NGWELEZANE MAIN ROAD PICK A STRAGHT AND TURN RIGHT INTO JOHN ROSS HIGH ' AND TURN LEFT AGAIN INTO RUPP RIFFLE UP TO RI	ROAD TURN LE A DRIVE JOIN C4 COSS INQE AND AND DROP STRA WAY (R34) TURN	FT AT INKANYAMBA DRIVE IN DUMISANE MAKHAYE TURN LEFT AT PICK AND DROP THEN TURN RIGHT INTO C27 CROSS CONTINUE WITH B33 TURN RIGHT INTO INKANYAMBA DRIVE GHT UP TO CIRCLE AND GO STRAGHT AND TURN LEFT INTO & LEFT IN ALUMIA ALLEE DROP OFF ONLY THEN TURN LEFT AT AXI RANK DROP OFF AND RETURN BACK WITH PASSENGERS		

		transport Department: Transport Province of KwaZulu-Nata	GAZETTE LGKZNG46-2023-FEB REGION: ALL
12.13	FROM NGWELEZ AVENUE PICK A DRIVE AGAIN ST TURN LEFT INTO TANNER ROAD	ND DROP STRAIGHT AND CROSS INKA RAIGHT INTO B33 PICK AND DROP CF D NGWELEZANE ROAD MAIN ROAD MA STRAIGHT TURN RIGHT INTO JOHN RO	EACH NGWELEZANE ROAD TURN LEFT AT INKANYAMBA IN DUMISANE MAKHAYE TURN LEFT AT INQE ANYAMBA DRIVE JOIN C4 PICK AND DROP THEN TURN RIGHT INTO C27 CROSS INKANYAMBA COSS INQE AND CONTINUE WITH B33 TURN RIGHT INTO INKANYAMBA DRIVE STRAIGHT THEN NN ROAD PICK AND DROP STRAIGHT UP TO CIRCLE AND GO STRAIGHT TURN LEFT INTO SSS HIGHWAY (R34) TURN RIGHT INTO BAY VIEW BOULEVARD STRAIGHT TURN RIGHT INTO KKING DROP OFF WAITING FOR PASSENGERS AND RETURN WITH PASSENGERS USING THE
12.14	INTO R34 JON R	OSS HIGHWAY AND STRAIGHT PASS ⁻ ND RETURN WITH PASSENGERS JUM	TAXI RANK INTO NGWELEZANE ROAD TURN LEFT AT CIRCLE INTO R102 (OLD N2) TURN RIGHT THE BRIDGE TURN RIGHT INTO MELOMED HOSPITAL OFF LOAD PASSENGERS AND LOAD P THE R34 INTO TANGAWIZI GARAGE PICK UP PASSENGERS AND RETURN WITH PASSENGERS
12.15	FROM APPROVE FIRST AND SEC INQE AVENUE P MR166 WESTER BIYELA STREET TILL THE ROAD LEFT TURN HIG EMPANGENI TO' ALTERNATIVE R FROM APPROVE FIRST AND SEC INQE AVENUE P MR166 WESTER	DND ROBOT, TURN LEFT INKANYAMB/ ICK AND DROP ALONG THE ROAD JOI N BYPASS PICK AND DROP TURN RIG INTO WEIGHTMAN AVENUE PICK AND BECOMES PRESIDENT SWART PICK AN SS ROAD THEN RIGHT INTO REX HENI WN DROPPING PASSENGERS AND PIC OUTE DTAXI RANK IN NGWELEZANE INTO 1 DND ROBOT, TURN LEFT INKANYAMB/ ICK AND DROP ALONG THE ROAD JOI N BYPASS PICK AND DROP TURN RIG	THE CIRCLE LEADING TO NGWELEZANE ROAD PICK AND DROP PASSENGERS PASSING THE A DRIVE AT DUMISANE MAKHAYE VILLAGE (UMHLATHUZE VILLAGE) PICK AND DROP LEFT INTO NING INTO LEFT INKANYAMBA DRIVE STRAIGHT TILL THE T JUNCTION THEN TURN RIGHT OPPOSITE O DROP, TURN LEFT INTO PRES SWART (APOLO AVENUE – HEUWELLAND SCHOOL) STRAIGHT IND DROP AND TURN LEFT R34 ESHOWE ROAD BECOMES MAIN ROAD BEFORE THE ROBOTS, DERSON PICK AND DROP, TURN RIGHT INTO MAXWELL STREET THEN LEFT INTO LOT 63 RANK XING THEN RETURN TO NGWELEZANE. THE CIRCLE LEADING TO NGWELEZANE ROAD PICK AND DROP PASSENGERS PASSING THE A DRIVE AT DUMISANE MAKHAYE VILLAGE (UMHLATHUZE VILLAGE) PICK AND DROP LEFT INTO NING INTO LEFT INKANYAMBA DRIVE STRAIGHT TILL THE T JUNCTION THEN TURN RIGHT INTO HT ON THE ROBOT INTO R34 ESHOWE ROAD BECOMES MAIN ROAD PASSING ROBOT THEN THE CIRCLE LEADING TO NGWELEZANE.

		transport Department: Transport Province of KwaZulu-Natal		GAZETTE LGKZNG46-2023-FEB REGION: ALL
1)	Application Nur	nber: APP0150454	2)	Gazette Number: LGKZNG46-2023-FEB
3)	Applicant: D MA ID NO. 9209055 Association: ZA		4)	Applicant Address: 20 PIGEON DRIVE YELLOWWOOD PARK DURBAN 4004
5)	Existing Licenc ID NO. NOT APP	e Holder: NOT APPLICABLE PLICABLE	6)	Existing Licence Holder Address: NOT APPLICABLE
7) 9) 11)	Type of applica Vehicle Type: M Region: UGU-O		8) 10)	Operating Licence Number: NOTAVAILABLE 1 X 14 (SEATED) + 0 (STANDING)
12.1	FORWARD ROU FROM APPROVI INTO REYNOLD PROCEED ALON AMANZIMITOTI / AT ISIPINGO, RI ALONG M4 AND RANK 61A ON B RETURN ROUTI FROM APPROVI STREET AND TI ALONG N2 PASS STREET LEFT II	ED TAXI RANK PORT SHEPSTONE PROCEED ALONG RYDE S STREET PROCCED AND TURN LEFT INTO CONNER STRE IG R102 AFTER MHLUNGWA BRIDGE TURN RIGHT TO JOIN ND TURN LEFT INTO M4, PROCEED ALONG N2 AND TURN EUNION, MEGA CITY, WEMA AND PROCEED ALONG ANF TL CROSS SMITH (ANTON LEMBEDE STREET), CROSS WEST ROOK STREET OFF-LOAD PASSENGERS. E: ED TAXI RANK 61A BROOK STREET PROCEED AND JOIN W JRN RIGHT INTO SMITH STREET (ANTON LEMBEDE) PROCI 2 JUMTHWALUME, PROCEED TURN LEFT INTO R102, PROC	ET, PROC I N2, PROC LEFT INT(JRN RIGH STREET (VEST STRE EED TURN EED PASS TREET TU	I TURN LEFT INTO DENIS SHEPSTONE STREET AND TURN RIGHT EED AND TURN RIGHT INTO AIKEN STREET JOIN R102 NORTH, SEED ALONG AND PASS SCOTTBURGH, PASS UMKOMAAS, PASS O M4 OR TURN LEFT INTO JOINER ROAD, PROCEED AND OFF-LOAD T INTO HIMALAYA ROAD AND TURN LEFT JOIN M4 PROCEED DR PIXLEY KASEME) AND JOIN BROOK STREET, PROCEED TO SEET (DR PIXLEY KASEME) AND PROCEED TURN RIGHT INTO BROAD A LEFT TO M4 SOUTH PROCEED AND JOIN N2 SOUTH, PROCEED HIBBERDENE PROCEED ALONG R102 TURN RIGHT INTO AIKEN IRN LEFT INTO DENIS SHEPSTONE TURN RIGHT INTO AIKEN N THE ROAD BEFORE DESTINATION.
12.2	FORWARD ROU FROM PORT SH IZINGOLWENI, H RIGHT INTO UM RETURN: FROM APPROVI TSOLO, QUMBU	EPSTONE TAXI RANK TURN RIGHT INTO MANDELA DRIVE, IARDING, LEFT INTO N2 PASS KOKSTAD, PASS MT AYLIFF, TATA TAXI RANK. ED TAXI RANK IN UMTATA TURN LEFT INTO MADEIRA STRE	, QUMBU, ⁻ EET TURN STON, BOB	TSOLO, MT FRERE PROCEED TO UMTATA INTO MADEIRA STREET RIGHT INTO N2 PROCEED ALONG N2 PASS MOUNT FRERE, BOYI AND PROCEED, TURN LETT INTO MANDELA DRIVE, PROCEED
12.3	FORWARD ROU FROM APPROV INTO REYNOLD INTO N2 PROCE VOSLOORUS, P RETURN: FROM APPROVI N3 AND TURN F TURN RIGHT IN	ED TAXI RANK IN PORT SHEPSTONE PROCEED ALONG RY S STREET, TURN LEFT INTO CONNOR STREET TURN RIGH ED AND TURN LEFT INTO R603, PROCEED AND TURN RIGH ROCEED INTO HARROW ROAD, ANDERSON STREET TO W ED TAXI RANK IN WANDERERS STREET TAXI RANK IN JOH, IGHT INTO R603 TO UMBUMBULU TURN RIGHT INTO N2, PI	IT INTO AII HT INTO N ANDERER ANNESBU ROCCED / HT INTO F	RG PROCEED TO N3, PROCEED TO PIETERMARITZBURG ALONG ALONG AND TURN LEFT INTO R102 PASS HIBBERDENE, PROCEED REYNOLDS STREET LEFT INTO DENIS SHEPSTONE STREET RIGHT
12.4	FORWARD ROU FROM APPROV TURN RIGHT IN PROCEED AND TURN RIGHT IN RETURN: FROM APPROV SOUTH PROCE CONNOR STRE	ED TAXI RANK IN PORT SHEPSTONE PROCEED ALONG RY TO WOOLY STREET AND TURN LEFT INTO CONNOR STREE TURN RIGHT INTO N2 NORTH PROCEED AND TURN LEFT I TO APPROVED TAXI RANK AT UMZINTO. ED TAXI RANK INTO UMZINTO TURN LEFT INTO UMZINTO N ED TAXI RANK INTO UMZINTO TURN LEFT INTO UMZINTO N ED AND PASS EFAFA, MTHWALUME, HIBBERDENE, PROCE	ET AND TU SEZELA R MAIN ROAI ED ALONO	EET TURN LEFT INTO DENIS SHEPSTONE STREET, PROCEED AND JRN RIGHT INTO AIKEN STREET, PROCEED TURN LEFT INTO R102, IOAD, PROCEED ALONG, PASS EMALANGENI, PROCEED STRAIGHT D, PROCEED ALONG INTO SEZELA ROAD, TURN RIGHT INTO N2 3 R102 TURN RIGHT INTO AIKEN STREET AND TURN LEFT INTO HEPSTONE STREET TURN RIGHT INTO RYDER STREET STRAIGHT
12.5	KZPRERC28082 FORWARD: FROM APPROVI QUALITY STREE AT BHUKUZINI F HOSPITAL PRO RETURN: FROM APPROVI PROCEED AND LEFT INTO R822 N2, PROCEED, AND TURN LEF	02 - PORT SHEPSTONE TO LUSIKISIKI (NEW) ED TAXI RANK PORT SHEPSTONE ALONG RYDER STREET ET, PROCEED TURN RIGHT INTO OSCAR NERO STREET AN ROCEED AND APSS AT NHLEZI, FLAGSTAFF, PLANGWENI CEED, TURN LEFT INTO APPROVED TAXI RANK LUSIKISIKI ED TAXI RANK LUSIKISIKI TURN LEFT INTO R61 NO PICK UF PASS AT REBOUDT, LUKHOLO, PELEPELE, SEAVIEW, POR PASS AT REBOUDT, LUKHOLO, PELEPELE, SEAVIEW, POR	ID TURN L , NKONZO P ON THE T EDWAR R103 IZO QUALITY SHEPSTO	SHT INTO NELSON MANDELA DRIVE, PROCEED TURN LEFT INTO LEFT N2, PROCEED ALONG R61 NO PICK UP ON THE ROAD, PASS MAGWAMBU, PHAMATHOU, THANDATHO, SAINT ELIZABETH ROAD, PROCEED ALONG R61 NO PICK UP AT FLAGSTAFF, BIZANA, D, TONGASI, SOUTH BROOM TURN RIGHT INTO ALFODAVE TURN TSHA ROAD TURN RIGHT INTO R61 PROCEED AND TURN LEFT INTO STREET, TURN RIGHT INTO NELSON MANDELA DRIVE, PROCEED INE AND OFF-LOAD.
12.6	FORWARD: FROM APPROVI QUALITY STREE TURN LEFT INTI REDOUBT, PELI RETURN: FROM APPROVI RANK LEFT INTI	ET AND RIGHT INTO NELSON MANDELA DRIVE, PROCEED T O N2, PROCEED AND TURN RIGHT INTO R61 NO PICK UP O EPELE, PROCEED ALONG R61 AND LEFT INTO APPROVED ED TAXI RANK BIZANA INTO R61 PROCEED ALONG R61 NO	TURN LEF OF PASSEN TAXI RAN PICKING AND TURN	UP PASSENGERS BEFORE REACHING PORT SHEPSTONE TAXI I LEFT INTO QUALITY STREET, PROCEED TURN RIGHT INTO

		transport Department: Transport Province of KwaZulu-Natal	GAZETTE LGKZNG46-2023-FEB REGION: ALL
12.7	FORWARD: FROM APPROVE AND PROCEED A PROCEED TO AF RETURN: FROM APPROVE IZINGOLWENI, M	ALONG, NO PICKING UP PASSENGERS, T PROVED TAXI RANK UMZIMKHULU AND D TAXI RANK UMZIMKHULU TURN INTO F URCHISON, BHOBHOYI, MARBURG, PRO	YDER STREET TURN RIGHT INTO NELSON MANDELA DRIVE, PROCEED TURN RIGHT INTO N2 PORN RIGHT INTO R56, PROCEED AND PASS AT MBIZWENI HOSPITAL, PASS AT RIETVLEI
12.8	FORWARD: FROM APPROVE PICK UP ON N2, APPROVED TAX RETURN: FROM APPROVE PROCEED PASS	PROCEED AND TURN INTO R56 PROCEE RANK KOKSTAD AND OFF-LOAD PASSE D TAXI RANK KOKSTAD LEFT INTO HOPE	A YDER STREET TURN RIGHT INTO NELSON MANDELA DRIVE PROCEED, TURN RIGHT N2 NO D AND JOIN KOKSTAD MAIN ROAD RIGHT INTO HOPE STREET, PROCEED TURN RIGHT INTO NGERS. E STREET LEFT INTO MAIN ROAD JOIN R56 NO PICK UP ON THE ROAD TURN LEFT INTO N2, RN LEFT INTO NELSON MANDELA DRIVE, TURN LEFT INTO RYDER STREET AND INTO

		transport Department: Transport Province of KwaZulu-Natal		GAZETTE LGKZNG46-2023-FEB REGION: ALL
1)	Application Nun	nber: APP0150466	2)	Gazette Number: LGKZNG46-2023-FEB
3)	Applicant: SS M ID NO. 81031358 Association: NC	324088	4)	Applicant Address: 14 HADLEIGH COURT 21 MAZEPPA STREET SOUTH BEACH DURBAN 4001
5)	Existing Licence ID NO. NOT APP	9 Holder: NOT APPLICABLE 2LICABLE	6)	Existing Licence Holder Address: NOT APPLICABLE
7)	Type of applicat	ion: NEW OPERATING LICENCE	8)	Operating Licence Number: 1325275
9)	Vehicle Type: O	THER	10)	1 X 0 (SEATED)
11)	Region: ETHEK	WENI AND ILEMBE		
12.1	KZPRERC2902380 - FROM 21 MAZEPPA STREET, 14 HARDLEIGH COURT, DURBAN TO POINTS WITHIN A RADIUS OF 50 (FIFTY) KILOMETERS THEREFROM AND RETURN TO 21 MAZZEPA STREET ,14 HARDLEIGH COURT DURBAN.			

		transport Department: Transport Province of KwaZulu-Natal		GAZETTE LGKZNG46-2023-FEB REGION: ALL	
1)	Application Nur	nber: APP0150469	2)	Gazette Number: LGKZNG46-2023-FEB	
3)	Applicant: MF k ID NO. 85031359 Association: M/		4)	Applicant Address: P.O BOX 60419 INGQAYIZIVELE 2957	
5)	Existing Licenc ID NO. NOT APP	e Holder: NOT APPLICABLE ² LICABLE	6)	Existing Licence Holder Address: NOT APPLICABLE	
7)	Type of applica	tion: NEW OPERATING LICENCE	8)	Operating Licence Number: NOTAVAILABLE	
9)	Vehicle Type: N	INIBUS	10)	1 X 15 (SEATED) + 0 (STANDING)	
11)	Region: AMAJU	BA			
12.1	2100F52202BQ0	0057662 - NEWCASTLE TO NORMANDEEN			
12.2	LENNOXTON W	TLE TAXI RANK EXIT WITH TERMINUS STREET TURN LI TH ROAD P39 TO NORMANDIEN PICK AND DROP RETU 0057632 - NEWCASTLE TAXI RANK TO NEWCASTLE TO	RNING USING	THERLAND STREET TURN RIGHT WITH SCOTT STREET TO SAME ROUTE.	
12.2	FROM TAXI RAI STREET, PROCI TURN RIGHT IN STRAIGHT VIA A	IK INTO TERMINUS STREET TURN LEFT AT VOORTREF EED STRAIGHT TURN RIGHT AT DRAKENSBURG DRIVE FO AMETHYST ROAD PROCEED STRAIGHT TURN RIGH	KER STREET PROCEED ST T AT DRAKEN	TURN LEFT INTO KIRKLAND STREET, TURN LEFT INTO ALLEN TRAIGHT, VIA MONTE VISTA, TURN LEFT INTO AQUAMARINE DRIVE, SBURG DRIVE, TURN LEFT INTO VICTORIA ROAD PROCEED ROBOT INTO ALLEN STREET PICK AND DROP TO AND FROM.	
12.3	FROM NEWCAS ALLEN STREET R621 ROAD TO	PROCEED STRAIGHT TO ARBOR PARK SUBURB, TURN	NRIGHT INTO	EKKER STREET TURN LEFT KIRKLAND STREET, TURN RIGHT INTO N11 ROAD PROCEED STRAIGHT TO BALLENGICH TURN LEFT INTO DANNHAUSER TOWN TURN LEFT TO DANNHAUSER APPROVED	
12.4	2202BR2100F500057612 - MADADENI (LIBRARY) TO NEWCASTLE FROM MADADENI LIBRARY AND COMMUNITY HALL, TURN LEFT INTO BEER WHOLESALE, TURN RIGHT AT ROBOT, AND PROCEED TO AMAJUBA COLLEGE, MAGISTRATE OFFICE. OR FROM MADADENI LIBRARY, TURN RIGHT TO ROAD INTERSECTION BETWEEN SECTION 2 AND 3, TURN LEFT TO KWASBALI TAVERN (BETWEEN 2 AND 3), TURN LEFT METHODIST CHURCH, PROCEED TO SECTION 1 CLINIC, KHUZANI SHOPPING CENTRE, PROCEED STRAIGHT TO BP GARAGE, AMAJUBA DISTRICT MUNICIPALITY OFFICE, IKHWEZI SECTION/POLICE STATION, TURN RIGHT AT ROBOT, TURN RIGHT TO INGAGANE ROAD INTERSECTION. TURN RIGHT AT THE ROBOT CROSSING INGAGANE RIVER TO MATUKUSA NEW TOWNSHIP AT KEYWAY MOTORS (MATUKUSA) ROBOT PROCEED STRAIGHT TO RAILWAY STATION KARBOCHEM. TURN LEFT ENTER ROAD N11 AND RIGHT INTO ALLEN STREET TO NEWCASTLE. INTO ARBOR PARK TOWN HOUSES, PROCEED ON ALLEN STREET ENTER NEWCASTLE. TURN LEFT AT KIRKLAND STREET, TURN RIGHT AT VOORTREKKER STREET PROCEED ACROSS TERMINUS STREET ENTER APPROVED NEWCASTLE TAXI RANK. RETURN WITH THE SAME ROUTE TO MADADENI TOWNSHIP				
12.5	2202BR2100F500057613 - MADADENI (HIGH SCHOOL) TO NEWCASTLE FROM MADADENI HIGH SCHOOL, TURN RIGHT AT EMATSHENI AMHLOPHE TO ENYOKENI SECTION 3, TURN LEFT VODACOM CONTAINERS TO BHEKUKUPHIWA RESTAURANT, LEFT AT EHASHINI STOP TO ST JOHN CHURCH, TURN RIGHT TOWARDS SHOPRITE CENTRE, RIGHT AT CLINIC NO.7, TO KWASBALI TAVERN, TURN LEFT AT METHODIST CHURCH, TO CLINIC NO.1 AT SECTION 1 TO SECTION1, TURN LEFT AT BP GARAGE, TO AMAJUBA MUNICIPALITY OFFICE, INTO IKHWEZI SECTION, TO MADADENI POLICE STATION, TURN RIGHT AT ROBOT, RIGHT AT INGAGANE INTERSECTION ROBOT, ENTER ROAD 0483 FROM UTRECHT, OSIZWENI TO NEWCASTLE, TURN RIGHT AT ROBOT, RIGHT AT INGAGANE INTERSECTION RUNN RIGHT ALLEN STREET AT KEYWAY MOTORS PROCEED STAIGHT, INTO RAILWAY STATION, KARBOCHEM OFF-RAMP TURN LEFT ENTER N11, TURN RIGHT ALLEN STREET TO NEWCASTLE, PROCEED ON ALLEN STREET, TURN LEFT AT KIRKLAND STREET, TURN RIGHT AT VOORTREKKER STREET, PROCEED ACROSS TERMINUS STREET ENTER APPROVED NEWCASTLE TAXI RANK. RETURN WITH SAME ROUTE TO MADADENI TOWNSHIP				
	ALTERNATE: ROUTE STARTING POINT SAME AS ABOVE BUT AT KEYWAY MOTORS PROCEED STRAIGHT, TO RAILWAY STATION, TO KARBOCHEM OFF-RAMP, TURN LEFT ENTER N11, TURN RIGHT AT ALLEN STREET TO NEWCASTLE, PROCEED STRAIGHT INTO ARBOR PARK SUBURBS PROCEED ALONG TERMINUS STREET ENTER NEWCASTLE APPROVED TAXI RANK. RETURN SAME ROUTE TO MADADENI TOWNSHIP.				
12.6	2028R2100F50057615 - MADADENI TO NEWCASTLE (TEXTILE INDUSTRY) FROM ZENZELE SHOPPING CENTRE, TURN RIGHT AT MADADENI HOSPITAL, TURN LEFT AT THOKOZA SHOPPING CENTRE, TURN RIGHT AT SCHOOL FOR DEAF, TURN LEFT CLINIC NO.5, SECTION5, VIA NTOBEKO L. P. SCHOOL, TURN LEFT OR RIGHT AMAJUBA COLLEGE, VIA MAGISTRATE OFFICE, VIA POLICE STATION, TURN RIGHT TO INGAGANE INTERSECTION, TURN RIGHT AT THE ROBOT CROSSING INGAGANE RIVER, VIA MATUKUSA NEW TOWNSHIP. AT KEWAY MOTORS (MATUKUSA) ROBOT TURN RIGHT AT INTERSECTION DETWEEN 5 AND 2 TOWARDS BEER WHOLESALE, TURN LEFT AT ROBOT, PROCEED. TURN LEFT AT CLINIC 3 SECTION 3 VIA KWASIBALI TAVERN, TURN LEFT AT METHODIST, VIA SECTION I, VIA AMAJUBA DISTRICT OFFICE, VIA KHUZANI SHOPPING CENTER, LEFT AT BP GARAGE, VIA MAGISTRATE VIA AMAJUBA DISTRICT, VIA KHWEZI SECTION, TURN RIGHT TINN RIGHT INTO P483 ROAD TO MATUKUSA NEW SETTLEMENT (PICK AND DROP) PROCEED STATION ROBOT, PROCEED STRAIGHT TURN RIGHT INTO P483 ROAD TO MATUKUSA NEW SETTLEMENT (PICK AND DROP) PROCEED STATION ROBOT, PROCEED STRAIGHT TURN RIGHT INTO P483 ROAD TO MATUKUSA NEW SETTLEMENT (PICK AND DROP) PROCEED STATIGHT, TURN AT KEWAY MOTORS INTO ASIPHEPHE ROAD PROCEED STRAIGHT ENTER ALBERT WESSELS DRIVE TO NEWCASTLE TEXTILE INDUSTRIES OFFLOAD AND LOAD ALL AROUND TEXTILE INDUSTRIES OR RETURN WITH SAME ROUTE TO MADDENI APPROVED TAXI RANK. PROCEED TURN LEFT AT CLINIC 3 SECTION 3 VIA KWASBALI TAVERN, LEFT AT METHODIST, VIA SECTION 1, VIA AMAJUBA DISTRICT OFFICE, VIA KHUZANI SHOPPING CENTER, LEFT AT BP GARAGE VIA MAGISTRATES OFFICE VIA AMAJUBA DISTRICT VIA SECTION, RIGHT AT TMADADENI POLICE STATION ROBOT, PROCEED TO NEWCASTLE CONTROLOGUE DATILE ROUTE TO ADAD LOAD AND LOAD ALL AROUND TEXTILE				
12.7	2202BR2100F500057617 - MADADENI (KWANYEMBE) TO NEWCASTLE FROM N SECTION TAXI RANK KWANYEMBE, TURN RIGHT ENTER P SECTION ENTER ROAD FROM P1 STOP, VIA POST BOX, TURN LEFT AT STAFFORD CLINIC OR RIGHT. TURN RIGHT ENTER M SECTION. TURN RIGHT AT ROAD INTERSECTION VIA DEDANGIFUNDE HIGH SCHOOL, TURN LEFT AT STAFFORD CLINIC OR RIGHT. TURN RIGHT ENTER M SECTION. TURN RIGHT AT ROAD INTERSECTION VIA DEDANGIFUNDE HIGH SCHOOL, TURN LEFT MUZIKAYISE JUNIOR PRIMARY, TURN RIGHT ENTER L SECTION STRAIGHT TURN LEFT ON ROAD BETWEEN SECTION 7 AND SECTION 6 TO MADADEN BREWERY VIA VIRGINIA SUPERMARKET, VIA MADADENI LIGHT INDUSTRES, VIA BINDA HARDWARE MOYOMUHLE TAXI RANK AND COMMUNITY CENTRE. AT ROBOT TURN RIGHT ENTER MAIN ROAD P483 FROM NEWCASTLE TO OSIZWENI, BUFFALO FLATS AND UTRECHT TO NEWCASTLE AT INGAGANE ROBOT CROSS-OVER INGAGANE RIVER TURN LEFT AT KEYWAY MOTORS ROBOT INTO ASIPHEPHE ROAD ENTER ALBERT WESSELS ROAD. VIA LIGHT AND TEXTILE INDUSTRIES BMABHODINI TO NEWCASTLE VIA PROTECTION SERVICE TURN RIGHT ALLEN STREET PROCEED TURN LEFT AT KIRKLAND STREET, TURN RIGHT AT VOORTREKKER STREET PROCEED ACROSS TERMINUS STREET, ENTER APPROVED NEWCASTLE TAXI RANK. RETURN WITH SAME ROUTE TO MADADAENI TOWNSHIP.				



12.9

transport

Department: Transport Province of KwaZulu-Natal

GAZETTE LGKZNG46-2023-FEB

REGION: ALL

12.8 2202BR2100F500057624 - MADADENI TO NEWCASTLE

FROM P1 SECTION 7(P) PROCEED STRAIGHT TO KUMAAKHULUKHULU SUPERMARKET, TURN LEFT AT THE CORNER PROCEED STRAIGHT, TURN RIGHT ENGULUBENI OR KUSAKUSA ENTER M-SECTION 7, VIA EYAKHO SHOPPING COMPLEX PROCEED STRAIGHT VIA EKHAMDUZE STORE, TURN LEFT AT LOKOTHWAYO BRICK & TILE SUPPLY, TURN RIGHT AT EKHAMDUZELIQUOR STORE ENTER L SECTION PROCEED, STRAIGHT TURN RIGHT, AT INTERSECTION, ENTER ROAD BETWEEN SECTION 7 (LO AND SECTION 6, TURN LEFT PROCEED STRAIGHT, VIA AMAZULU HIGH SCHOOL, TURN LEFT AT EYETHU MOTORS SPARES. PROCEED STRAIGHT ON ROAD BETWEEN MADADENI HOSPITAL AND SECTION 6, TURN LEFT AT ZENZELE SHOPPING CENTRE ENTER ROAD BETWEEN SECTION 5 MADADENI HOSPITAL, PROCEED STRAIGHT TURN RIGHT ENTER ROAD SECTION 5 AND OPEN VELD, VIA CRIPPLE CENTRE, VIA CIRCUIT OFFICE, VIA AMAJUBA TECHNOLOGY CENTRE PROCEED STRAIGHT TURN LEFT, VIA AMAJUBA COLLEGE, VIA MAGISTRATES OFFICE, VIA MADADENI POLICE STATION PROCEED STRAIGHT ACROSS ROBOT, TURN LEFT, VIA AMAJUBA COLLEGE, VIA MATUKUSA NEW SETTLEMENT, TURN RIGHT KEYWAY ROBOT ENTER ASIPHEPHE ROAD PROCEED STRAIGHT ENTER ALBERT WESSELS DRIVE, VIA EMABHODINI PROCEED STRAIGHT VIA ENGINE GARAGE, PROCEED STRAIGHT ACROSS ROBOT, TURN RIGHT AT ROBOT INTO FARADAY STREET, VIA KADBRO VEHICLE TESTING ENTER HARDWICK STREET, TURN OR PROCEED STRAIGHT, VIA VLAM CRESCENT TURN RIGHT AT HARDWICK STREET, TURN RIGHT AT INREX KEYKER STREET PROCEED STRAIGHT, TURN RIGHT AT ROBOT INTO FARADAY STREET, TURN LEFT AT KIRKLAND STREET, TURN RIGHT AT VOORTREKKER STREET PROCEED STRAIGHT, TURN RIGHT AT ROBOT INTO FARADAY STREET, RANK. RETURN SAME ROUTE TO P1 SECTION 7. 2202BR2202BS00057622 - MADADENI TO OSIZWENI

2202BR2202BS00057622 - MADADENI TO OSIZWENI FROM MADADENI TO OSIZWENI TOWNSHIP FROM MAGISTRATE OFFICE, MADADENI TOWNSHIP, TURN LEFT ENTER ROAD BETWEEN SECTION 2 AND MUNICIPALITY OFFICES. TURN RIGHT AT BP GARAGE PROCEED STRAIGHT VIA IMBONGOLWENI CHURCH, VIA KHUZANI SHOPPING CENTRE VIA METHODIST CHURCH. SECTIONS 1 PROCEED STRAIGHT AT FOUR WAY STOP ON ROAD BETWEEN RIVERSIDE HOUSES AND SECTION 3 TURN RIGHT AT KWAMABOYA. VIA EHASHINI STOP. VIA ST HOHN CHURCH, TURN RIGHT AT CHECKERS SHOPPING CENTER VIA CLINIC SECTION 3, TURN LEFT AT CLINIC, AND PROCEED VIA MADADENI LIBRARY, VIA BEER WHOLESALE DEPORT, VIA MAZIBUYE TESTING STATION. PROCEED STRAIGHT, AT ZENZELE SHOPPING CENTER, TURN RIGHT AND TURN LEFT VIA MADADENI HOSPITAL ROAD BETWEEN SECTION 6 AND MADADENI HOSPITAL, TURN LEFT AT AMAZULU HIGH SCHOL, TURN RIGHT AT ROAD INTERSECTION (ROAD BETWEEN SECTION 6 AND SECTION7), VIA MADADA SHOPPING ENTERPRISE, TURN RIGHT AT MADADENI BREWERY VIA MOYOMUHLE TAXI RANK, TURN LEFT AT THE ROBOT ENTER ROAD TO OSIZWENI AND UTRECHT VIA NINE MILE STOP, VIA BLAAUBOSCH AREA, TURN RIGHT AT EMPANGENI, TURN LEFT AT THE ROBOT ENTER ROAD TO OSIZWENI AND UTRECHT VIA OHUBIMFUNDO S. P. SCHOOL AND VIA XOLANI HIGH SCHOOL. TURN RIGHT AT KWAMASHU STOP. TURN LEFT AT MHAZIMA RESTAURANT AND HLANGANANI. SHOPPING CENTRE, PROCEED STRAIGHT, TURN RIGHT AT KOAD INTERSECTION VIA OSIZWENI BUSINESS ARE, VIA POST OFFICE (OSIZWENI) AND S.A.P.S. STATION, TURN LEFT PROCEED STRAIGHT TO TO TAK, TURN LEFT KWAMBHOKO (SAND SUPPLY DEPORT) VIA LONG HOMES HOUSING, TURN RIGHT AT MATSHEKETSHENI SECTION, VIA KWA BOB SHOPPING CENTRE, AND MASKOPHASINI, TURN LEFT AT DEPOT. ON THE THIRD ROAD FROM KHUZANI SHOPPING CENTRE, TURN RIGHT VIA KWAMAKHANYA SHOPPING CENTRE, TURN RIGHT AT KWAA VILAKAZI CORNER HOUSE, VIA 5 STAR CENTRE AND FIRE STATION OSIZWENI, AND TURN RIGHT AT T.V. LIQUOR STORE. PROCEED STRAIGHT AT KWAA VILAKAZI CORNER HOUSE, VIA 5 STAR CENTRE AND FIRE STATION OSIZWENI, AND TURN RIGHT AT T.V. LIQUOR STORE. PROCEED STRAIGHT AT KAKALASPAN AREA (RURAL AREA) VIA MILLENNIUM CASH S

X		transnart			
25		transport Department:		GAZETTE	
2		Transport		LGKZNG46-2023-FEB	
	AND AND A STATE	Province of KwaZulu-Natal		REGION: ALL	
1)	Application Nur	nber: APP0150470	2)	Gazette Number: LGKZNG46-2023-FEB	
3)	Applicant: SM M ID NO. 8307275		4)	Applicant Address: P.O.BOX141547	
		ADADENI TAXI OWNERS ASSOCIATION		MADADENI 2951	
5)		e Holder: NOT APPLICABLE	6)	Existing Licence Holder Address:	
	ID NO. NOT APP	PLICABLE		NOT APPLICABLE	
7)	Type of applica	tion: NEW OPERATING LICENCE	8)	Operating Licence Number: NOTAVAILABLE	
9)	Vehicle Type: N	IINIBUS	10)	1 X 15 (SEATED) + 0 (STANDING)	
11)	Region: AMAJU	ВА			
12.1	FROM MADADE VOORTREKKER LEFT INTO N11 INTERSECTION BP GARAGE ON STRAIGHT VIA M BOXER SHOPPI	STREET, TURN LEFT AT KIRKLAND STREET, TURN ROAD PROCEED STRAIGHT TURN RIGHT TO P483 ENTER R34 ROAD PROCEED STRAIGHT TURN LEF ROAD TO VRYHEID, TURN RIGHT AT CROSS ROAI GELMOTH, TURN LEFT AT ENKWALINI NDUNDULU NG CENTER ENTER ?A? TAXI RANK EMPANGENI, F	N RIGHT AT ALLEN ROAD VIA BLAAUE T AT BLOODRIVEI DS BEFORE ENTE AREA PROCEED S	I RANK PROCEED ACROSS TERMINUS STREET INTO STREET PROCEED STRAIGHT VIA ARBOR PARK SUBURB, TURN 30SCH OSIZWENI TO UTRECHT, TURN RIGHT AT UTRECHT ROAD R ENTER R33 ROAD AND R34 PROCEED STRAIGHT VIA STILWATER RING VRYHEID PROCEED ON R34 ROAD VIA VRYHEID PROCEED TRAIGHT ON R34 ENTER EMPANGENI MAIN ROAD TURN RIGHT AT UTE TO MADADENI SECTION 6 NEWCASTLE.	
12.2	FROM NEWCAS TURN RIGHT EN	0057627 - NEWCASTLE TO LADYSMITH. TLE APPROVED TAXI RANK PROCEED ACROSS TE ITER ALLEN STREET, TURN RIGHT TO N11 JOIN CF E ROUTE TO NEWCASTLE.	ERMINUS STREET RAWCHAW STREE	ENTER VOORTREKKER STREET TURN LEFT AT KIRKLAND STREET, T, TURN LEFT ENTER LADYSMITH APPROVED TAXI RANK RETURN	
12.3	FROM NEWCAS	0057662 - NEWCASTLE TO NORMANDEEN TLE TAXI RANK EXIT WITH TERMINUS STREET TUF TH ROAD P39 TO NORMANDIEN PICK AND DROP F		THERLAND STREET TURN RIGHT WITH SCOTT STREET TO	
12.4	2100F52202EN1 FROM NEWCAS TURN RIGHT TO	0057626 - NEWCASTLE TO ESTCOURT TLE APPROVED TAXI RANK, TURN RIGHT AT VOOF N11, TURN LEFT TO HELPMEKKAR, TURN TO PET	RTREKKER, TURN ERS ROAD, TURN	LEFT TO KIRKLAND STREET, TURN RIGHT ENTER ALLEN STREET, RIGHT TO COLENSE ROAD, TURN LEFT TO R103, ENTER RT TAXI RANK. RETURN WITH THE SAME ROUTE TO NEWCASTLE.	
12.5	2100F522068T10057628 - NEWCASTLE TO PITERMARITZBURG. FROM NEWCASTLE APPROVED TAXI RANK PROCEED ACROSS TERMINUS STREET, ENTER VOORTREKKER STREET, TURN LEFT TO KIRKLAND STREET, TURN RIGHT ENTER ALLEN STREET, TURN LEFT TO N11, TURN LEFT TO HELPMEKKAR ROAD, TURN RIGHT TO PETERS ROAD THROUGH INDUSTRIAL, TURN RIGHT TO COLENSO ROAD, TURN RIGHT TON3, TURN LEFT TO CHURCH STREET, TURN LEFT TO EAST STREET ENTER PIETERMARITZBURG APPROVED TAXI RANK. RETURN WITH THE SAME ROUTE TO NEWCASTLE.				
12.6	2100F522076I10057639 - NEWCASTLE TO NONGOMA MADADENI TO SECTION 6 IN NEWCASTLE TO NONGOMA FROM MADADENI SECTION 6 PROCEED STRAIGHT TO CAVAN FARM ROBOT, TURN LEFT ROAD INTERSECTION ENTER P483 ROAD, VIA OSIZWENI TO UTRECHT, TURN RIGHT AT UTRECHT ROAD INTERSECTION ENTER R34 ROAD PROCEED STRAIGHT VIA NHLAZADELO SCHOOL, TURN LEFT AT BLOOD RIVER ENTER R33 AND R34 TO VRYHEID PROCEED STRAIGHT AT CROSS ROADS BEFORE REACHING VRYHEID ON REACHING R34 ROAD PROCEED STRAIGHT VIA BHEKUZULU TOWNSHIP ENTER R69 ROAD LOUWSBURG, PROCEED STRAIGHT VIA DRIEFONTEIN, VIA CORONATION, TURN RIGHT ENTER R618 ROAD VIA NGOME FOREST, VIA BENEDICT HOSPITAL TO NONGOMA TOWN PROCEED STRAIGHT ENTER RONGOMA TAXI RANK, RETURN SAME ROUTE TO MADADENI SECTION 6 AND NEWCASTLE.				
12.7	2100F52207I010057635 - NEWCASTLE TO MONDLO FROM APPROVED TAXI RANK IN NEWCASTLE PROCEED STRAIGHT ACROSS TERMINUS STREET INTO VOORTREKKER STREET, TURN LEFT AT KIRKLAND STREET, TURN RIGHT AT ALLEN STREET PROCEED STRAIGHT, VIA ARBOR PARK SUBURB. TURN LEFT ENTER N11 ROAD, TURN RIGHT INTO P483 ROAD VIA OSIZWENI TO UTRECHT, TURN RIGHT AT UTRECHT ROAD INTERSECTION ENTER ROAD R34 ROAD. PROCEED STRAIGHT AT BLOOD RIVER PROCEED STRAIGHT ACROSS R33 ROAD ENTER P54 ROAD TO NQUTHU, TURN LEFT AT KWAGRACE SHOPPING CENTRE PROCEED STRAIGHT ON THAT ROAD ENTER MONDLO. TURN LEFT TO MONDLO TAXI RANK. RETURN SAME ROUTE TO NEWCASTLE.				
12.8	FROM NEWCAS ACROSS TERMI PROCEED STRA TURN LEFT AT (NUS STREET, INTO VOORTREKKER STREET, TURI NGHT VIA ARBOR PARK SUBURBS, TURN LEFT EN	N LEFT AT KIRKLA TER N11 ROAD PF ETURN THE SAME	M NEWCASTLE TAXI RANK IN NEWCASTLE PROCEED STRAIGHT ND STREET, TURN RIGHT AT ALLAN STREET (MAIN STREET) IOCEED STRAIGHT, TURN RIGHT INTO P483 PROCEED STRAIGHT ROAD TO CAVERN ROBOT, TURN LEFT AT ROBOT, ENTER P483 N ENTER R34 ROAD PROCEED.	
12.9	FROM TAXI RAI STREET, PROCI TURN RIGHT IN STRAIGHT VIA A	EED STRAIGHT TURN RIGHT AT DRAKENSBURG DI TO AMETHYST ROAD PROCEED STRAIGHT TURN F	TREKKER STREET RIVE PROCEED ST RIGHT AT DRAKEN	TURN LEFT INTO KIRKLAND STREET, TURN LEFT INTO ALLEN RAIGHT, VIA MONTE VISTA, TURN LEFT INTO AQUAMARINE DRIVE, SBURG DRIVE, TURN LEFT INTO VICTORIA ROAD PROCEED ROBOT INTO ALLEN STREET PICK AND DROP TO AND FROM.	
12.10	2202BQ2100HB10057641 - NEWCASTLE TO PONGOLA FROM NEWCASTLE TAXI RANK PROCEED STRAIGHT ACROSS TERMINUS STREET TURN LEFT AT KIRKLAND STREET TURN RIGHT AT ALLEN STREET (MAIN STREET) PROCEED STRAIGHT TO ARBOR PARK SUBURB TURN LEFT ENTER N11 ROAD, PROCEED STRAIGHT TURN RIGHT AT ALLEN STREET OSIZWENI, UTRECHT TURN RIGHT AT UTRECHT ROAD INTERSECTION ENTER R34 ROAD PROCEED STRAIGHT TURN LEFT AT BLOODRIVER ROAD INTERSECTION ENTER R33 AND R34 PROCEED STRAIGHT TO STILWATER BP GARAGE TURN RIGHT AT CROSS ROAD BEFORE REACHING VRYHEID PROCEED ON R34 TO BHEKZULU TOWNSHIP ENTER R69 ROAD TO LOUWSBURG TURN LEFT AT ROAD INTERSECTION ENTER R66 ROAD TO MAGUDU, TURN LEFT ENTER N2 ROAD PROCEED STRAIGHT ENTER PONGOLA TAXI RANK RETURN SAME ROUTE TO NEWCASTLE.				
12.11	2202BQ2202BQ00057642 - NEWCASTLE TO DANNHAUSER FROM NEWCASTLE TAXI RANK ENTER TERMINUS STREET, TURN LEFT AT VOORTREKKER STREET TURN LEFT KIRKLAND STREET, TURN RIGHT INTO ALLEN STREET PROCEED STRAIGHT TO ARBOR PARK SUBURB, TURN RIGHT INTO N11 ROAD PROCEED STRAIGHT TO BALLENGICH TURN LEFT INTO R621 ROAD TO SKOBARIN SETTLEMENT PROCEED STRAIGHT TURN RIGHT ENTER DANNHAUSER TOWN TURN LEFT TO DANNHAUSER APPROVED TAXI RANK, RETURN WITH SAME ROUTE TO NEWCASTLE.				
12.12	2202BQ2207B50	0057663 - NEWCASTLE TO UTRECHT			
				IKLAND STREET AND TURN LEFT TO 31 ALLEN STREET AND TURN ECHT INTO APPROVED TAXI RANK AND RETURN BACK USING THE	

		transport	
210		transport	GAZETTE
24		Department: Transport	LGKZNG46-2023-FEB
	ASSAULTE SAUL	Province of KwaZulu-Natal	REGION: ALL
12.13	FROM NEWCAS KIRKLAND STRE STRAIGHT, TUR STRAIGHT, TUR PROCEED STRA	EET, TURN RIGHT AT ALLEN STREET PF N RIGHT INTO P483 VIA OSIZWENI TO U N LEFT AT BLOOD RIVER ENTER R33 R	SBURG CROSS TERMINUS STREET INTO VOORTREKKER STREET PROCEED STRAIGHT, TURN LEFT AT OCEED STRAIGHT VIA ARBOR PARK SUBURB, TURN LEFT ENTER N11 ROAD PROCEED TRECHT, TURN RIGHT AT UTRECHT ROAD INTERSECTION ENTER R34 ROAD PROCEED DAD AND R34 PROCEED STRAIGHT TO VRYHEID, TURN LEFT AT STILWATER BP GARAGE RSBURG TURN RIGHT AT KRUGER STREET PROCEED STRAIGHT ENTER PAULPIETERSBURG
12.14	FROM MADADE COLLEGE, MAG KWASBALI TAVE STRAIGHT TO B INGAGANE ROA (MATUKUSA) RC NEWCASTLE IN	ISTRATE OFFICE. OR FROM MADADEN ERN (BETWEEN 2 AND 3), TURN LEFT M P GARAGE, AMAJUBA DISTRICT MUNIG D INTERSECTION. TURN RIGHT AT THE JBOT PROCEED STRAIGHT TO RAILWA TO ARBOR PARK TOWN HOUSES, PROI ER STREET PROCEED ACROSS TERMI	ICASTLE RN LEFT INTO BEER WHOLESALE, TURN RIGHT AT ROBOT, AND PROCEED TO AMAJUBA LIBRARY, TURN RIGHT TO ROAD INTERSECTION BETWEEN SECTION 2 AND 3, TURN LEFT TO ETHODIST CHURCH, PROCEED TO SECTION 1 CLINIC, KHUZANI SHOPPING CENTRE, PROCEED IPALITY OFFICE, IKHWEZI SECTION/POLICE STATION, TURN RIGHT AT ROBOT, TURN RIGHT RO ROBOT CROSSING INGAGANE RIVER TO MATUKUSA NEW TOWNSHIP AT KEYWAY MOTORS ' STATION KARBOCHEM. TURN LEFT ENTER ROAD N11 AND RIGHT INTO ALLEN STREET TO YEED ON ALLEN STREET ENTER NEWCASTLE. TURN LEFT AT KIRKLAND STREET, TURN RIGHT NUS STREET ENTER APPROVED NEWCASTLE TAXI RANK. RETURN WITH THE SAME ROUTE TO
12.15	FROM MADADE BHEKUKUPHIW/ TO KWASBALI T MUNICIPALITY (ROBOT, ENTER TURN ENTER RI N11, TURN RIGH	A RESTAURANT, LEFT AT EHASHINI STI: AVERN, TURN LEFT AT METHODIST CH PFICE, INTO IKHWEZI SECTION, TO M/ ROAD 0483 FROM UTRECHT, OSIZWED GHT ALLEN STREET AT KEYWAY MOTO IT AT ALLEN STREET TO NEWCASTLE, STREET, PROCEED ACROSS TERMINL /NSHIP	D NEWCASTLE ISHENI AMHLOPHE TO ENYOKENI SECTION 3, TURN LEFT VODACOM CONTAINERS TO ISHENI AMHLOPHE TO ENYOKENI SECTION 3, TURN LEFT VODACOM CONTAINERS TO JRCH, TO CLINIC NO.1 AT SECTION 1 TO SECTION1, TURN LEFT AT BP GARAGE, TO AMAJUBA DADENI POLICE STATION, TURR NIGHT AT NOBOT, RIGHT AT INGAGANE INTERSECTION I TO NEWCASTLE, TURN RIGHT AT KEYWAY MOTORS TO EMABHODI, PROTECTION SERVICE RS PROCEED STRAIGHT, INTO RAILWAY STATION, KARBOCHEM OFF-RAMP TURN LEFT ENTER PROCEED ON ALLEN STREET, TURN LEFT AT KIRKLAND STREET, IURN RIGHT AT S STREET ENTER APPROVED NEWCASTLE TAXI RANK. RETURN WITH SAME ROUTE TO
	STARTING POIN ENTER N11, TUP STREET ENTER	IT SAME AS ABOVE BUT AT KEYWAY M RN RIGHT AT ALLEN STREET TO NEWC NEWCASTLE APPROVED TAXI RANK. F	DTORS PROCEED STRAIGHT, TO RAILWAY STATION, TO KARBOCHEM OFF-RAMP, TURN LEFT ASTLE, PROCEED STRAIGHT INTO ARBOR PARK SUBURBS PROCEED ALONG TERMINUS ETURN SAME ROUTE TO MADADENI TOWNSHIP.
12.16	FROM ZENZELE FOR DEAF, TUR POLICE STATIO TOWNSHIP. AT I AT ROBOT, PRC OFFICE, VIA KHI MADADENI POL PROCEED STRA TEXTILE INDUS' PROCEED TURN KHUZANI SHOPI	N LEFT CLINIC NO.5, SECTION5, VIA NT N, TURN RIGHT TO INGAGANE INTERSI KEWAY MOTORS (MATUKUSA) ROBOT IOCEED. TURN LEFT AT CLINIC 3 SECTIC UZANI SHOPPING CENTER, LEFT AT BF ICE STATION ROBOT, PROCEED STRAI NIGHT, TURN AT KEWAY MOTORS INTO TRIES OFFLOAD AND LOAD ALL AROUN & LEFT AT CLINIC 3 SECTION 3 VIA KWAP PING CENTER, LEFT AT BP GARAGE VI	EXTILE INDUSTRY) IADADENI HOSPITAL, TURN LEFT AT THOKOZA SHOPPING CENTRE, TURN RIGHT AT SCHOOL DBEKO L. P. SCHOOL, TURN LEFT OR RIGHT AMAJUBA COLLEGE, VIA MAGISTRATE OFFICE, VIA CTION, TURN RIGHT AT THE ROBOT CROSSING INGAGANE RIVER, VIA MAGISTRATE OFFICE, VIA URN RIGHT AT INTERSECTION BETWEEN 5 AND 2 TOWARDS BEER WHOLESALE, TURN LEFT N 3 VIA KWASIBALI TAVERN, TURN LEFT AT METHODIST, VIA SECTION I, VIA AMAJUBA DISTRICT GARAGE, VIA MAGISTRATE VIA AMAJUBA DISTRICT, VIA IKHWEZI SECTION, TURN RIGHT AT SHT TURN RIGHT INTO P483 ROAD TO MATUKUSA NEW SETTLEMENT (PICK AND DROP) ASIPHEPHE ROAD PROCEED STRAIGHT ENTER ALBERT WESSELS DRIVE TO NEWCASTLE D TEXTILE INDUSTRIES OR RETURN WITH SAME ROUTE TO MADADENI APPROVED TAXI RANK. SBALI TAVERN, LEFT AT METHODIST, VIA SECTION 1, VIA AMAJUBA DISTRICT OFFICE, VIA MAGISTRATES OFFICE VIA AMAJUBA DISTRICT VIA IKHWEZI SECTION, RIGHT AT MADADENI R RETURN WITH SAME ROUTE TO APPROVED CHECKERS TAXI RANK.
12.17	FROM N SECTIO CLINIC OR RIGH MUZIKAYISE JU BREWERY VIA V CENTRE. AT RO INGAGANE ROB ROAD. VIA LIGH LEFT AT KIRKLA	IT. TURN RIGHT ENTER M SECTION. TU NIOR PRIMARY, TURN RIGHT ENTER L IIRGINIA SUPERMARKET, VIA MADADEI BOT TURN RIGHT ENTER MAIN ROAD F OT CROSS-OVER INGAGANE RIVER TU T AND TEXTILE INDUSTRIES EMABHOD	IT ENTER P SECTION ENTER ROAD FROM P1 STOP, VIA POST BOX, TURN LEFT AT STAFFORD RN RIGHT AT ROAD INTERSECTION VIA DEDANGIFUNDE HIGH SCHOOL, TURN LEFT SECTION STRAIGHT TURN LEFT ON ROAD BETWEEN SECTION 7 AND SECTION 6 TO MADADENI IL LIGHT INDUSTRIES, VIA BINDA HARDWARE MOYOMUHLE TAXI RANK AND COMMUNITY 483 FROM NEWCASTLE TO OSIZVENI, BUFFALO FLATS AND UTRECHT TO NEWCASTLE AT RN LEFT AT KEYWAY MOTORS ROBOT INTO ASIPHEPHE ROAD ENTER ALBERT WESSELS INI TO NEWCASTLE VIA PROTECTION SERVICE TURN RIGHT ALLEN STREET PROCEED TURN KKER STREET PROCEED ACROSS TERMINUS STREET, ENTER APPROVED NEWCASTLE TAXI
12.18	2202BR2100F50	0057624 - MADADENI TO NEWCASTLE	
	RIGHT ENGULU LEFT AT LOKOT INTERSECTION, AT EYETHU MO' CENTRE ENTER CRIPPLE CENTE MAGISTRATES MATUKUSA NEV EMABHODINI PF VIA KADBRO VE PROCEED STRA TURN LEFT AT H RANK. RETURN	BENI OR KUSAKUSA ENTER M-SECTION HWAYO BRICK & TILE SUPPLY, TURN F ENTER ROAD BETWEEN SECTION 7 (L TORS SPARES. PROCEED STRAIGHT O ROAD BETWEEN SECTION 5 MADADEI E, VIA CIRCUIT OFFICE, VIA AMAJUBA DFFICE, VIA MADADENI POLICE STATIC V SETTLEMENT, TURN RIGHT KEYWAY ROCEED STRAIGHT VIA ENGINE GARAC HICLE TESTING ENTER HARDWICK STI JGHT, TURN LEFT KINGS HOTEL ENTEI JIRKLAND STREET, TURN RIGHT AT VO SAME ROUTE TO P1 SECTION7.	IAKHULUKHULU SUPERMARKET, TURN LEFT AT THE CORNER PROCEED STRAIGHT, TURN 17, VIA EYAKHO SHOPPING COMPLEX PROCEED STRAIGHT VIA EKHAMDUZE STORE, TURN (GHT AT EKHAMDUZELUQUOR STORE ENTER L SECTION PROCEED, STRAIGHT TURN RIGHT, AT 0 AND SECTION 6, TURN LEFT PROCEED STRAIGHT, VIA AMAZULU HIGH SCHOOL, TURN LEFT 1 ROAD BETTWEEN MADADENI HOSPITAL AND SECTION 6, TURN LEFT AT ZENZELE SHOPPING 11 HOSPITAL, PROCEED STRAIGHT TURN RIGHT ENTER ROAD SECTION 5 AND OPEN VELD, VIA 11 HOSPITAL, PROCEED STRAIGHT TURN RIGHT ENTER ROAD SECTION 5 AND OPEN VELD, VIA 11 HOSPITAL, PROCEED STRAIGHT TURN RIGHT ON P483 ROAD, TO NEWCASTLE, VIA N PROCEED STRAIGHT ACROSS ROBOT, TURN RIGHT ON P483 ROAD, TO NEWCASTLE, VIA 8, PROCEED STRAIGHT ACROSS 4 WAY STOP TURN RIGHT AT ROBOT INTO FARADAY STREET, 14, HARDING STRET PROCEED STRAIGHT, VIA VLAM CRESCENT TURN RIGHT AT HARDWICK STREET 14, HARDING STRET PROCEED STRAIGHT TERNINUS ENTER APPROVED NEWCASTLE TAXI
12.19	FROM MADADE MUNICIPALITY (METHODIST CH AT KWAMABOY) CLINIC, AND PR ZENZELE SHOP LEFT AT AMAZU ENTERPRISE, T UTRECHT VIA N STRAIGHT VIA (RESTAURANT A POST OFFICE ((VIA LONG HOME DEPOT. ON THE VILAKAZI CORN	DFFICES. TURN RIGHT AT BP GARAGE URCH. SECTIONS 1 PROCEED STRAIGI A. VIA EHASHINI STOP. VIA ST HOHN CI OCEED VIA MADADENI LIBRARY, VIA BI PING CENTER, TURN RIGHT AND TURN ILU HIGH SCHOOL, TURN RIGHT AT RO. URN RIGHT AT MADADENI BREWERY V INE MILE STOP. VIA BLAAUBOSCH ARE DHUBIMFUNDO S. P. SCHOOL AND VIA 3 ND HLANGANANI SHOPPING CENTRE, SIZWENI) AND S.A.P.S. STATION, TUR 25 HOUSING, TURN RIGHT AT MATSHE I THIRD ROAD FROM KHUZANI SHOPPIN ER HOUSE, VIA 5 STAR CENTRE AND F	ISTRATE OFFICE, MADADENI TOWNSHIP, TURN LEFT ENTER ROAD BETWEEN SECTION 2 AND ROCCEED STRAIGHT VIA IMBONGOLWENI CHURCH, VIA KHUZANI SHOPPING CENTRE VIA IT AT FOUR WAY STOP ON ROAD BETWEEN RIVERSIDE HOUSES AND SECTION 3 TURN RIGHT URCH, TURN RIGHT AT CHECKERS SHOPPING CENTER VIA CLINIC SECTION 3, TURN RIGHT TER WHOLESALE DEPORT, VIA MAZIBUYE TESTING STATION. PROCEED STRAIGHT, AT LEFT VIA MADADENI HOSPITAL ROAD BETWEEN SECTION 6 AND MADADENI HOSPITAL, TURN D INTERSECTION, ROAD BETWEEN SECTION 6 AND SECTION7, VIA MADDDA SHOPPING A MOYOMUHLE TAXI RANK, TURN LEFT AT THE ROBOT ENTER ROAD TO OSIZWENI AND A, TURN RIGHT AT EMPANGENI, TURN LEFT AT THE ROBOT ENTER ROAD TO OSIZWENI AND A, TURN RIGHT AT EMPANGENI, TURN LEFT AT THE ROBOT ENTER ROAD TO OSIZWENI AND A, TURN RIGHT AT EMPANGENI, TURN LEFT AT MEHAZIMA PROCEED STRAIGHT, TURN RIGHT AT ROAD INTERSECTION VIA OSIZWENI BUSINESS ARE, VIA LEFT PROCEED STRAIGHT TO TOP TANK, TURN LEFT AT MEHAZIMA PROCEED STRAIGHT VIA KWA BOS SHOPPING CENTRE, AND MASKOPHASINI, TURN LEFT AT IG CENTRE, TURN RIGHT VIA KWAMAKHANYA SHOPPING CENTER, TURN RIGHT AT KWA RE STATION OSIZWENI, AND TURN RIGHT AT LOUR SCHTER, TURN RIGHT AT KWA RE STATION OSIZWENI, AND TURN RIGHT AT LOUR CENTRE. SHORE. PROCED STRAIGHT VIA SAM SOME SAME SAME SOME TO MADADENI TO WONSHIP.

		transport Department: Transport Province of KwaZulu-Natal		GAZETTE LGKZNG46-2023-FEB REGION: ALL
12.20	2207GY2202DH1	0047662 - NQUTHU TO LADYSMITH		
	KAREL LANDMA	N STREET, JOINING R68 AND PROCEED AL		UGH DUNDEE ALONG VICTORIA STREET, INTO ALONG N11-2 TO LADYSMITH. AT THE FIRST DNG THE FORWARDS ROUTE IN REVERSE
12.21	K2NPR32000882OL98657 - MADADENI TO NEWCASTLE MALL.			
	STREET, RIGHT MM1 STREET, PI PASSENGERS, F MANGOSUTHU E MDLALOSE STRI MANDELA ROAD	TO MP 1, PICK AND DROP, RIGHT TO MP1 S CK UP PASSENGERS, RIGHT TO MAD 9 (NK RIGHT TO UNNAMED STREET, PICK UP PAS SUTHELEZI ROAD, LEFT TO PRINCE SHING, EET, LEFT TO AMAJUBA ROAD, PASS BP PE	STREET, PICK AND DROP, LEFT TO UNNAME! (OSI MMJ NGUBANE), PICK UP PASSENGERS SENGERS, LEFT TO MR15 STREET, PICK UP NNGE ROAD, PICK UP PASSENGERS, RIGHT "STROL STATION, PASS AMAJUBA DISTRICT M "OCK AND DROP, LEFT TO N11, RIGHT TO ALL	PASSENGERS, RIGHT TO APARINCE TO NKOSI BHAMBATHA ROAD, LEFT TO DR. F

		transport			GAZETTE		
2		Department:			LGKZNG46-2023-FEB		
4		Transport Province of KwaZulu-Nata	al		REGION: ALL		
1)	Application Nur	nber: APP0150478	2)	Gaz	ette Number: LGKZNG46-2023-FEB		
3)	Applicant: M JA ID NO. 7212065	LI	4)	App 05 \ PHO	Dicant Address: MILLOW PARK PLACE DENIX		
5)	Existing Licenc ID NO. NOT APP	e Holder: NOT APPLICABLE PLICABLE	6)		s sting Licence Holder Address: T APPLICABLE		
7)	Type of applica	tion: NEW OPERATING LICENCE	8)	Оре	erating Licence Number: LGKZN1403001663		
9)	Vehicle Type: N	IINIBUS	10)	1 X	15 (SEATED) + 0 (STANDING)		
11)	Region: GREAT	ER NORTH					
12.1	2206LS2206LS0	0054209 - UMDLOTI TO DURBAN					
	ON-RAMP M4 SO ON-RAMP M4 SO GREY STREET, WAY IN THE RE	DUTH TO DURBAN, RIGHT ORDINANCI PRINCE EDWARD STREET TAXI RANK VERSE DIRECTION.	OCKS DRIVE, LIGHTHOUSE F E ROAD, BECOMING LEOPOL	OAD, LE D STRE	I FT TANNAGER WAY, LAGOON DRIVE, LIGHTHOUSE ROAD ET, RIGHT WARWICK AVENUE, RIGHT ALICE STREET, RIGHT RIGHT OLD FORT ROAD, LEFT M4, HENCE ALONG THE SAME		
12.2	2206LS2206LS0	0054210 - WATERLOO TO DURBAN					
	TO ROAD M27, I		TO STANGER STREET, RIGHT	INTO O	TIFANOT ROAD 20214, PYTHON ROAD, WOODPECKER ROAD RDINANCE ROAD, INTO LEOPOLD STREET, RIGHT INTO NK.		
		MON ROAD 2028, CROCODILE ROAD,			A ROAD, ROAD 20214, STIFANOT ROAD, ROAD 20114, LILLY OFF – RAMP SOUTH ALONG M4 TO -		
	UMHLANGA RO ROAD M4 SOUT		CKS DRIVE, BECOMING LIGH	THOUSE	ROAD, TANNAGER WAY, LAGOON DRIVE, LIGHTHOUSE		
	SECOND ALTER	NATIVE.					
	AVENUE, RIGHT	M4 OFF-RAMP TO LA LUCIA MALL, LEFT INTO LINK ROAD, LEFT ARMSTRONG AVENUE, AND TURN AROUND AT THE TAXI RANK ON ARMSTRONG AVENUE, RIGHT LINK ROAD, RIGHT RODGE ROAD TO M4 ON-RAMP ALONG M4 INTO STANGER STREET, RIGHT ORDINANCE ROAD, INTO LEOPOLD STREET, RIGHT INTO WARWICK AVENUE, RIGHT ALICE STREET, RIGHT GREY STREET, LEFT INTO PRINCE ALFRED STREET TAXI RANK.					
	RETURN ROUTE	<u>.</u>					
		FROM PRINCE EDWARD STREET, LEFT INTO FIELD STREET, RIGHT INTO OLD FORT ROAD, LEFT INTO STANGER STREET INTO M4 AND PROCEED ALONG THE ALTERNATIVES SET OUT ABOVE IN REVERSE.					
12.3	2206LS2206LS0	0054211 - WATERLOO TO VERULAM					
	RÓAD TO M27 A (B). FROM APPF	(A). FROM AN APPROVED TAXI RANK IN CROCODILE ROAD, BAT ROAD, WOODPECKER ROAD, STIFANAT ROAD 20214, PYTHON ROAD, WOODPECKER ROAD TO M27 ALONG M27 TO THE TAXI RANK IN IRELAND STREET AND RETURN ALONG THE SAME ROUTE. (B). FROM APPROVED TAXI RANK IN MDENI ROAD, CROCODILE ROAD, TO ROAD 20250, ROAD 2026, LOVISA ROAD, 2028, CROCODILE ROAD, PLUM STREET 20108, ON M27 ALONG M27 TO THE TAXI RANK IN IRELAND STREET AND RETURN ALONG THE SAME ROUTE.					
	FIRST ALTERNA	TIVE					
	STREET, INTO I	RELAND STREET TAXI RANK AND RET			TUS ROAD, TEMPLE VALLEY, GARLAND STREET, MOSS		
	SECOND ALTER	NATIVE					
12.4		ANK PROCEED TO SOUTH RIDGE, WA		M27 TO	WATERLOO.		
12.4	(A) FROM AN AF ROAD TO M27 T	PROVED TAXI RANK IN CROCODILE F	ROAD, BAT ROAD, WOODPEC		AD, STIFANAT ROAD 20214, PYTHON ROAD, WOODPECKER DCEED ALONG PHOENIX HIGHWAY TO PHOENIX PLAZA TAXI		
	20113, LEMON F		STREET ON M27 TO M4 ON F	AMP SC	ISA ROAD 20214, STIFANAT ROAD, ROAD 20114, LILLY ROAD JUTH TO R79, OTTAWA R102 TO PHOENIX HIGHWAY,		
12.5	2206LS2206LS00054213 - PIESANG TO KWAMASHU STATION						
		ROAD 108466 (NEW ROAD) LEFT INT AD TO RANK AND RETURN ALONG TH		'ALA RO	AD, LEFT INTO SIBISI ROAD, RIGHT BHEJANE ROAD, RIGHT		
12.6		0054214 - PIESANG TO DURBAN	TE GAME NOUTE.				
		AD 108466 (NEW ROAD) LEFT DALME /AY TAXI RANK, RIGHT INTO FIELD ST			COAD BECOMING ROAD 102 UMNGENI ROAD, SOLDIERS WAY TO CENTENARY ROAD RANK.		
	FROM RANK ROAD 108466 (NEW ROAD), LEFT DALMENY ROAD, LEFT NTUZUMA ACCESS ROAD RIGHT BECOMING R102, M25, RIGHT ALONG N2 TO N2 OFF RAMP WITH INANDA ROAD, LEFT M21 INANDA ROAD THROUGH SPRINGFIELD PARK, RIGHT NORTH COAST ROAD, BECOMING UMNGENI ROAD, RIGHT LEOPOLD STREET WARWICK AVENUE TO CENTENARY ROAD TAXI RANK. (NO PICKING UP OF PASSENGERS ALONG UMNGENI ROAD).						
	OFF RAMPWITH	M21 AND UMNGENI LEFT M19, INTO U LEFT INTO LEOPOLD STREET, WARW	JMNGENI M19 CONNAUGHT	BRIDGE,	IOAD BECOMING ROAD 102 M25, RIGHT N2 ALONG N2 TO ITS UMNGENI ROAD SOLDIERS WAY TAXI RANK, RIGHT INTO TAXI RANK.(NO PICKING UP OF PASSENGERS ALONG		

		transport Department: Transport		GAZETTE LGKZNG46-2023-FEB		
	AND	Province of KwaZulu-Natal		REGION: ALL		
1)	Application Nun	nber: APP0150480	2)	Gazette Number: LGKZNG46-2023-FEB		
3)	Applicant: M JA ID NO. 72120654 Association: PIE		4)	Applicant Address: 05 WILLOW PARK PLACE PHOENIX 4068		
5)	Existing Licence ID NO. NOT APP	e Holder: NOT APPLICABLE PLICABLE	6)	Existing Licence Holder Address: NOT APPLICABLE		
7)	Type of applicat	tion: NEW OPERATING LICENCE	8)	Operating Licence Number: LGKZN1403001660		
9)	Vehicle Type: M	INIBUS TAXI	10)	1 X 9-16 (SEATED) + 0 (STANDING)		
11)	Region: GREAT	ER NORTH				
12.1	2206LS2206LS00	0054216 - CHARTER SERVICE				
12.2		TAXI RANK TO POINT WITHIN THE PROVINCE OF KZN ON 0054209 - UMDLOTI TO DURBAN	LY NO PIC	KING UP OR SETTING DOWN OF PASSENGERS EN ROUTE.		
12.2	FROM APPROVE ON-RAMP M4 SC ON-RAMP M4 SC GREY STREET, WAY IN THE RE	ED RANK ON M27 (PREVIOUSLY ROAD 96) AT CALTEX GAF DUTH, LEFT M4 SOUTH UMHLANGA ROCKS DRIVE, LIGHTH JUTH TO DURBAN, RIGHT ORDINANCE ROAD, BECOMING	HOUSE RO	TO AN AD, LEFT TANNAGER WAY, LAGOON DRIVE, LIGHTHOUSE ROAD STREET, RIGHT WARWICK AVENUE, RIGHT ALICE STREET, RIGHT REET, RIGHT OLD FORT ROAD, LEFT M4, HENCE ALONG THE SAME		
12.3						
	A) FROM AN APPROVED RANK IN CROCODILE ROAD, BAT ROAD, WOODPECKER ROAD, STIFANOT ROAD 20214, PYTHON ROAD, WOODPECKER ROAD TO ROAD M27, M24 OFF RAMP SOUTH ALONG M4, INTO STANGER STREET, RIGHT INTO ORDINANCE ROAD, INTO LEOPOLD STREET, RIGHT INTO ALICE STREET, RIGHT INTO GREY STREET, LEFT INTO PRINCE EDWARD STREET TAXI RANK.					
		MON ROAD 2028, CROCODILE ROAD, PLUM STREET 2010		LOVISA ROAD, ROAD 20214, STIFANOT ROAD, ROAD 20114, LILLY TO M4 OFF – RAMP SOUTH ALONG M4 TO -		
	UMHLANGA ROCKS OFF-RAMP LEFT UMHLANGA ROCKS DRIVE, BECOMING LIGHTHOUSE ROAD, TANNAGER WAY, LAGOON DRIVE, LIGHTHOUSE ROAD M4 SOUTH.					
	SECOND ALTERNATIVE.					
	M4 OFF-RAMP TO LA LUCIA MALL, LEFT INTO LINK ROAD, LEFT ARMSTRONG AVENUE, AND TURN AROUND AT THE TAXI RANK ON ARMSTRONG AVENUE, RIGHT LINK ROAD, RIGHT RODGE ROAD TO M4 ON-RAMP ALONG M4 INTO STANGER STREET, RIGHT ORDINANCE ROAD, INTO LEOPOLD STREET, RIGHT INTO WARWICK AVENUE, RIGHT ALICE STREET, RIGHT GREY STREET, LEFT INTO PRINCE ALFRED STREET TAXI RANK.					
	RETURN ROUTE	1.				
	ALONG THE ALT	ERNATIVES SET OUT ABOVE IN REVERSE.	OLD FORT	ROAD, LEFT INTO STANGER STREET INTO M4 AND PROCEED		
12.4		0054211 - WATERLOO TO VERULAM				
	RÓAD TO M27 A (B). FROM APPR	LONG M27 TO THE TAXI RANK IN IRELAND STREET AND F	RETURN AL D ROAD 20	250, ROAD 2026, LOVISA ROAD, 2028, CROCODILE ROAD, PLUM		
	FIRST ALTERNA	TIVE				
		THE ROUTES AS SET OUT IN PARAGRAPHS (A) AND (B) AL RELAND STREET TAXI RANK AND RETURN ALONG THE SA		TO LOTUS ROAD, TEMPLE VALLEY, GARLAND STREET, MOSS E.		
	SECOND ALTER	NATIVE				
	_	IRELAND TAXI RANK PROCEED TO SOUTH RIDGE, WATERLOO MPA WAYBRIDGE, M27 TO WATERLOO.				
12.5	(A) FROM AN AP ROAD TO M27 T	2206LS2206LS200054212 - WATERLOO TO PHOENIX PLAZA (A) FROM AN APPROVED TAXI RANK IN CROCODILE ROAD, BAT ROAD, WOODPECKER ROAD, STIFANAT ROAD 20214, PYTHON ROAD, WOODPECKER ROAD TO M27 TO M4 ON RAMP SOUTH TO R79 OTTAWA R102 TO PHOENIX HIGHWAY, PROCEED ALONG PHOENIX HIGHWAY TO PHOENIX PLAZA TAXI RANK AND RETURN ALONG THE SAME ROUTE.				
	20113, LEMON R PROCEED ALON	(B) FROM APPROVED TAXI RANK IN MDENI ROAD, CROCODILE ROAD, TO ROAD 2026, LOVISA ROAD 20214, STIFANAT ROAD, ROAD 20114, LILLY ROAD 20113, LEMON ROAD 2028, CROCODILE ROAD, PLUM STREET ON M27 TO M4 ON RAMP SOUTH TO R79, OTTAWA R102 TO PHOENIX HIGHWAY, PROCEED ALONG PHOENIX P1929 TAXI RANK AND RETURN ALONG THE SAME ROUTE.				
12.6		0054213 - PIESANG TO KWAMASHU STATION				
	FROM RANK ON ROAD 108466 (NEW ROAD) LEFT INTO ITHENDELE DRIVE INTO NYALA ROAD, LEFT INTO SIBISI ROAD, RIGHT BHEJANE ROAD, RIGH MALANDELA ROAD TO RANK AND RETURN ALONG THE SAME ROUTE.					



transport

Department: Transport **Province of KwaZulu-Natal**



REGION: ALL

12.7 2206LS2206LS00054214 - PIESANG TO DURBAN

FROM RANK ROAD 108466 (NEW ROAD) LEFT DALMENY ROAD, LEFT NTUZUMA ACCESS ROAD BECOMING ROAD 102 UMNGENI ROAD, SOLDIERS WAY TO SOLDIERS WAY TAXI RANK, RIGHT INTO FIELD STREET, LEFT INTO LEOPOLD STREET TO CENTENARY ROAD RANK.

FROM RANK ROAD 108466 (NEW ROAD), LEFT DALMENY ROAD, LEFT NTUZUMA ACCESS ROAD RIGHT BECOMING R102, M25, RIGHT ALONG N2 TO N2 OFF RAMP WITH INANDA ROAD, LEFT M21 INANDA ROAD THROUGH SPRINGFIELD PARK, RIGHT NORTH COAST ROAD, BECOMING UMNGENI ROAD, RIGHT LEOPOLD STREET WARWICK AVENUE TO CENTENARY ROAD TAXI RANK. (NO PICKING UP OF PASSENGERS ALONG UMNGENI ROAD).

FROM RANK ROAD 108466 (NEW ROAD), LEFT DALMENY ROAD LEFT NTUZUMA ACCESS ROAD BECOMING ROAD 102 M25, RIGHT N2 ALONG N2 TO ITS OFF RAMPWITH M21 AND UMNGENI LEFT M19, INTO UMNGENI M19 CONNAUGHT BRIDGE, UMNGENI ROAD SOLDIERS WAY TAXI RANK, RIGHT INTO FIELD STREET, LEFT INTO LEOPOLD STREET, WARWICK AVENUE TO CENTENARY ROAD TAXI RANK.(NO PICKING UP OF PASSENGERS ALONG UMNGENI ROAD).

	bepartment: Transport Province of KwaZulu-Nat	al	GAZETTE LGKZNG46-2023-FEB REGION: ALL		
1)	Application Number: APP0150496	2)	Gazette Number: LGKZNG46-2023-FEB		
3)	Applicant: MC CELE ID NO. 7802245523081 Association: MTWALUME TAXI ASSOCIATION	4)	Applicant Address: PO BOX 35173 HIBBERDENE KWA ZULU NATAL KWA-ZULU NATAL 4220		
5)	Existing Licence Holder: NOT APPLICABLE ID NO. NOT APPLICABLE	6)	Existing Licence Holder Address: NOT APPLICABLE		
7)	Type of application: NEW OPERATING LICENCE	8)	Operating Licence Number: NOTAVAILABLE		
9)	Vehicle Type: MINIBUS	0, 10)	1 X 15 (SEATED) + 0 (STANDING)		
11)	Region: UGU-OGWINI				
12.1	22064C21004R10049099 - MTWALUME TO DURBAN M	ETRO			
		ENUE, LEFT INTO ETNA LANE	NG THE N2, INTO M4 (ALBERT LUTHULI FREEWAY), LEFT INTO AND PROCEED TO AN APPROVED TAXI RANK AT THE CORNER OF		
	STREET, RIGHT INTO MARKET ROAD, LEFT INTO MC AS DESCRIBED IN 1, TO THE MTWALUME TAXI RANK	ORE ROAD, INTO M4 (ALBERT	DNGATE ROAD, LEFT INTO WARWICK AVENUE, RIGHT INTO ALICE LUTHULI FREEWAY) ALONG THE M4, INTO THE M2 AND PROCEED		
12.2	22064C2100HE00049100 - MTWALUME TO PORT SHE	PSTONE			
	FROM MTWALUME TAXI RANK, ALONG ISIPOFU ROAD TO OLD MAIN ROAD (PORT SHEPSTONE AND HIBBERDENE) LEFT INTO HIBBERDENE SPAR T RANK (DROP AND PICK UP) LEFT INTO PORT SHEPSTONE OLD MAIN ROAD, TURN RIGHT INTO BAISLY STREET, RIGHT INTO CONNOR STREET, LEF INTO REYNOLD STREET, LEFT INTO NELSON MANDELA AVENUE, RIGHT INTO PORT SHEPSTONE TAXI RANK. OR ALONG MAIN ROAD, RIGHT INTO ANGLICAN CHURCH ROAD, LEFT INTO NELSON MANDELA AVENUE, RIGHT INTO PORT SHEPSTONE TAXI RANK. OR ALONG MARBURGH ROAD INTO INDUSTRIAL AREA, DROP AND PICK AND RETURN INTO PORT SHEPSTONE TAXI RANK ALONG THE SAME ROUTE. RETURN JOURNEY ALONG NELSON MANDELA AVENUE RIGHT INTO REYNOLD STREET, LEFT INTO ACKEN STREET LEFT INTO DURBAN OLD MAIN ROAD TO HIBBERDE AND INTO ISIPOFU OLD MAIN ROAD TO UMZUMBE MAGESTERIAL DISTRICT COURT AT TURTON INTO MTWALUME TAXI RANK. OR LEFT INTO ISIPOFU ROAD TO MABHELENI SHAYA MOYA TAXI RANK, DROP AND PICK UP, AND RETURN TO MTWALUME TAXI RANK. OR FROM MTWALUME TAXI RANK ALONG KWAHLONGWA TRIBAL AUTHORITY ROAD, RIGHT INTO PORT SHEPSTONE OLD MAIN ROAD, RIGHT INTO BAISLY STREET, LEFT INTO CONNOR STREET ALONG RIGHT INTO REYNOLD STREET INTO ACKEN STREET INTO PORT SHEPSTONE TAXI RANK. OR				
12.3	22064C22063U00047688 - 1.7 FROM MTWALUME TAXI RANK TO UMZUMBE				
	ALONG ISIPOFU ROAD P73 ALONG LEFT TURN INTO PEAKSTONE D895, ALONG LEFT TURN MSWILILI D946, ALONG RETURN FROM KWAHLONGWA STORE PICK AND DROP BACK TO MORRISONS CLINIC TAXI RANK D949 LEFT TURN INTO ETSHENI D950 PICK AND DROP ALONG KWAHLONGWA TRIBAL AUTHORITY TO HIBBERDENE. -OR- ALONG KWAHLONGWA TRIBAL AUTHORITY ROAD RIGHT TURN INTO PORT SHEPSTONE OLD MAIN ROAD RIGHT TURN INTO BAISLY STREET ALONG LEFT TURN INTO CONNOR STREET ALONG RIGHT TURN TO REYNOLD STREET ALONG LEFT TURN TO PORT SHEPSTONE TAXI RANK. RETURN JOURNEY				
12.4	USE THE SAME ROUTES AS ABOVE. ALL LOCAL ROL 22064C22063V00047687 - MTWALUME TO HIBBERDE				
12.4		T TURN INTO UMZINTO OLD M	AIN ROAD, RIGHT TURN INTO MTWALUME STATION 79 RIGHT TURN		
12.5	22064C22066V10049101 - MTWALUME TO UMZINTO				
	INTO IFAFA BEACH, NO R84 (DROP AND PICK UP) AN ALONG R104 WEST, RIGHT INTO UMZINTO AND PRO OR FROM MTWALUME TAXI RANK LEFT INTO AND ALON UMZINTO MAIN ROAD AND PROCEED RIGHT INTO U OR RIGHT INTO PARK RYNIE OLD MAIN ROAD AND PRO PROCEED ALONG THE SAME ROUTE TO UMZINTO.	ROM MTWALUME TAXI RANK LEFT INTO AND ALONG UMZINTO OLD MAIN ROAD, LEFT INTO ESPERANZA MAIN ROAD TO UMZINTO, RIGHT INTO JMZINTO MAIN ROAD AND PROCEED RIGHT INTO UMZINTO TAXI RANK. DR RIGHT INTO PARK RYNIE OLD MAIN ROAD AND PROCEED TO SCOTTBURGH HOSPITAL, RIGHT TURN INTO SCOTTBURGH TAXI RANK, DROP OFF, AND			
	RETURN JOURNEY: ALONG MAIN ROAD, R104 FROM UMZINTO, LEFT INTO PARK RYNIE ROAD RIGHT INTO N2 FREEWAY, LEFT INTO IFAFA BEACH, R84 DROP AND RETU INTO N2 FREEWAY, LEFT INTO UMZUMBE RIGHT TURN ALONG MTWALUME WEST SIDE OF MTWALUME R79 LEFT INTO PORT SHESPTONE OLD MAIN ROAD ALONG ISIPOFU ROAD, RIGHT INTO MTWALUME TAXI RANK. OR FROM UMZINTO TAXI RANK ALONG MAIN ROAD RIGHT TURN INTO HIBBERDENE OLD MAIN RIGHT INTO MTWALUME TAXI RANK.				

		transport Department: Transport Province of KwaZulu-Nata	GAZETTE LGKZNG46-2023-FEB REGION: ALL
12.6	2206LS22066V1	0047685 - MTWALUME TO UMZINTO	
	IFAFA BEACH N		RIGHT TURN INTO MTWALUME STATION NO.79,LEFT TURN INTO N2 FREEWAY LEFT TURN INTO TREEWAY ALONG LEFT TURN INTO PARK RYNIE UMZINTO 104 ALONG WEST OF PARK RYNIE TO JRN INTO UMZINTO TAXI RANK.
	-OR-		
	RIGHT INTO UN SCOTTBURGH	IZINTO MAIN ROAD ALONG RIGHT TURI	ITO OLD MAIN ROAD ALONG LEFT TURN INTO ESPERANZA MAIN ROAD TO UMZINTO ALONG N INTO UMZINTO TAXI RANK OR RIGHT TURN INTO PARK RYNIE OLD MAIN ROAD ALONG RGH HOSPITAL RIGHT TURN INTO SCOTTBURGH TAXI RANK DROP OFF OR ALONG O UMZINTO TAXI RANK.
	BACK INTO N2 I	OAD UMZINTO LEFT TURN INTO PARK I	RYNIE ROAD RIGHT TURN INTO N2 FREEWAY ALONG LEFT TURN INTO IFAFA BEACH 84 DROP RIGHT TURN ALONG MTWALUME 79 LEFT TURN INTO PORT SHEPSTONE OLD MAIN ROAD
	-OR-		
	RETURN FROM RANK.	UMZINTO TAXI RANK ALONG MAIN RO.	AD RIGHT TURN INTO HIBBERDENE OLD MAIN ROAD ALONG RIGHT TURNS MTWALUME TAXI
12.7	2206LS22067A1	0047684 - MTWALUME TO PORT SHEPS	TONE
	DROP AND PICK	K UP THEN TURN LEFT INTO PORT SHE GLEFT TURN INTO REYNOLD STREET A	OAD PORT SHEPSTONE AND HIBBERDENE TURN LEFT INTO HIBBERDENE SPAR TAXI RANK PSTONE OLD MAIN ROAD ALONG RIGHT TURN INTO BAISLY STREET RIGHT TURN INTO CONNOR LONG LEFT TURN INTO NELSON MANDELA AVENUE ALONG RIGHT TURN INTO PORT
	-OR-		
			I CHURCH ROAD ALONG LEFT TURN INTO NELSON MANDELA AVENUE ALONG RIGHT TURN INTO ROAD INTO FACTORIES DROP AND PICK BACK INTO PORT SHEPSTONETAXI RANK.

		transport Department: Transport Province of KwaZulu-Natal		GAZETTE LGKZNG46-2023-FEB REGION: ALL	
1)	Application Nu	nber: APP0150498	2)	Gazette Number: LGKZNG46-2023-FEB	
3)	Applicant: MC (ID NO. 7802245	CELE	2) 4)	Applicant Address: PO BOX 35173 HIBBERDENE KWA ZULU NATAL KWA-ZULU NATAL 4220	
5)	Existing Licenc ID NO. NOT APP	e Holder: NOT APPLICABLE PLICABLE	6)	Existing Licence Holder Address: NOT APPLICABLE	
7)	Type of applica	tion: NEW OPERATING LICENCE	8)	Operating Licence Number: NOTAVAILABLE	
9)	Vehicle Type: N		10)	1 X 15 (SEATED) + 0 (STANDING)	
11)	Region: UGU-O	GWINI			
12.1	22064C21004R1	0049099 - MTWALUME TO DURBAN METRO			
	MOORE ROAD		ETNA LANE A	IG THE N2, INTO M4 (ALBERT LUTHULI FREEWAY), LEFT INTO IND PROCEED TO AN APPROVED TAXI RANK AT THE CORNER OF	
12.2	STREET, RIGHT AS DESCRIBED			NGATE ROAD, LEFT INTO WARWICK AVENUE, RIGHT INTO ALICE UTHULI FREEWAY) ALONG THE M4, INTO THE M2 AND PROCEED	
	FROM MTWALUME TAXI RANK, ALONG ISIPOFU ROAD TO OLD MAIN ROAD (PORT SHEPSTONE AND HIBBERDENE) LEFT INTO HIBBERDENE SPAR RANK (DROP AND PICK UP) LEFT INTO PORT SHEPSTONE OLD MAIN ROAD, TURN RIGHT INTO BAISLY STREET, RIGHT INTO CONNOR STREET, LE INTO REVNOLD STREET, LEFT INTO NELSON MANDELA AVENUE, RIGHT INTO PORT SHEPSTONE TAXI RANK. OR ALONG MAIN ROAD, RIGHT INTO ANGLICAN CHURCH ROAD, LEFT INTO NELSON MANDELA AVENUE, RIGHT INTO PORT SHEPSTONE TAXI RANK. OR ALONG MARBURGH ROAD INTO INDUSTRIAL AREA, DROP AND PICK AND RETURN INTO PORT SHEPSTONE TAXI RANK ALONG THE SAME ROUTE RETURN JOURNEY ALONG NELSON MANDELA AVENUE RIGHT INTO REYNOLD STREET, LEFT INTO ACKEN STREET LEFT INTO DURBAN OLD MAIN ROAD TO HIBBERD AND INTO ISIPOFU OLD MAIN ROAD TO UMZUMBE MAGESTERIAL DISTRICT COURT AT TURTON INTO MTWALUME TAXI RANK. OR RETURN JOURNEY ALONG NELSON MANDELA AVENUE RIGHT INTO REYNOLD STREET, LEFT INTO ACKEN STREET LEFT INTO DURBAN OLD MAIN ROAD TO HIBBERD AND INTO ISIPOFU ROAD TO MABHELENI SHAYA MOYA TAXI RANK, DROP AND PICK UP, AND RETURN TO MTWALUME TAXI RANK. OR RETURN JOURNEY ROAD TO MABHELENI SHAYA MOYA TAXI RANK, DROP AND PICK UP, AND RETURN TO MTWALUME TAXI RANK. OR RON SIPOFU ROAD TO MABHELENI SHAYA MOYA TAXI RANK, DROP AND PICK UP, AND RETURN TO MTWALUME TAXI RANK. OR RON SIPOFU ROAD TO MABHELENI SHAYA MOYA TRIBAL AUTHORITY ROAD, RIGHT INTO PORT SHEPSTONE OLD MAIN ROAD, RIGHT INTO BAISLY STREET, LEFT INTO CONNOR STREET ALONG RIGHT INTO REYNOLD STREET INTO PORT SHEPSTONE TAXI RANK AND RETURN ALONG S ROUTE INTO REVERSE.				
12.3	22064C22063U00047688 - 1.7 FROM MTWALUME TAXI RANK TO UMZUMBE ALONG ISIPOFU ROAD P73 ALONG LEFT TURN INTO PEAKSTONE D895, ALONG LEFT TURN MSWILILI D946, ALONG RETURN FROM KWAHLONGWA STORE PICK AND DROP BACK TO MORRISONS CLINIC TAXI RANK D949 LEFT TURN INTO ETSHENI D950 PICK AND DROP ALONG KWAHLONGWA TRIBAL AUTHORITY TO HIBBERDENE. -OR- ALONG KWAHLONGWA TRIBAL AUTHORITY ROAD RIGHT TURN INTO PORT SHEPSTONE OLD MAIN ROAD RIGHT TURN INTO BAISLY STREET ALONG LEFT TURN INTO CONNOR STREET ALONG RIGHT TURN TO REYNOLD STREET ALONG LEFT TURN TO PORT SHEPSTONE TAXI RANK. RETURN JOURNEY USE THE SAME ROUTES AS ABOVE. ALL LOCAL ROUTES DROP AND PICK UPS.				
12.4	ALONG MTWAL			NN ROAD, RIGHT TURN INTO MTWALUME STATION 79 RIGHT TURN	
12.5		/AY ALONG LEFT TURN INTO HIBBERDENE SPAR TAXI 0049101 - MTWALUME TO UMZINTO	KANK.		
	22064C22066V10049101 - MTWALUME TO UMZINTO FROM MTWALUME TAXI RANK ALONG ISIPOFU OLD MAIN ROAD TO UMZINTO, RIGHT INTO MTWALUME STATION, NO 79, LEFT INTO N2 FREEWAY, LEF INTO IFAFA BEACH, NO R84 (DROP AND PICK UP) AND RETURN TO N2 FREEWAY, ALONG N2, LEFT INTO PARK RYNIE AND PROCEED TO UMZINTO ALONG R104 WEST, RIGHT INTO UMZINTO AND PROCEED TO UMZINTO TAXI RANK. OR FROM MTWALUME TAXI RANK LEFT INTO AND ALONG UMZINTO OLD MAIN ROAD, LEFT INTO ESPERANZA MAIN ROAD TO UMZINTO, RIGHT INTO UMZINTO MAIN ROAD AND PROCEED RIGHT INTO UMZINTO TAXI RANK. OR RIGHT INTO PARK RYNIE OLD MAIN ROAD AND PROCEED TO SCOTTBURGH HOSPITAL, RIGHT TURN INTO SCOTTBURGH TAXI RANK, DROP OFF, AND PROCEED ALONG THE SAME ROUTE TO UMZINTO. RETURN JOURNEY:				
	INTO N2 FREEW ROAD ALONG IS OR		LUME WEST S	O N2 FREEWAY, LEFT INTO IFAFA BEACH, R84 DROP AND RETURN IDE OF MTWALUME R79 LEFT INTO PORT SHESPTONE OLD MAIN D MAIN RIGHT INTO MTWALUME TAXI RANK.	

			transport Department: Transport Province of KwaZulu-Nat	al	GAZETTE LGKZNG46-2023-FEB REGION: ALL
1	2.6	2206LS22066V10	0047685 - MTWALUME TO UMZINTO		
		IFAFA BEACH N		O RIGHT TURN INTO MTWALUME STATION NO.79,LI 2 FREEWAY ALONG LEFT TURN INTO PARK RYNIE TURN INTO UMZINTO TAXI RANK.	
		-OR-			
		RIGHT INTO UM SCOTTBURGH F	ZINTO MAIN ROAD ALONG RIGHT TU	ZINTO OLD MAIN ROAD ALONG LEFT TURN INTO ES RN INTO UMZINTO TAXI RANK OR RIGHT TURN INT BURGH HOSPITAL RIGHT TURN INTO SCOTTBURGH TO UMZINTO TAXI RANK.	O PARK RYNIE OLD MAIN ROAD ALONG
		BACK INTO N2 F	DAD UMZINTO LEFT TURN INTO PARK	K RYNIE ROAD RIGHT TURN INTO N2 FREEWAY ALC E RIGHT TURN ALONG MTWALUME 79 LEFT TURN I	
		-OR-			
		RETURN FROM RANK.	UMZINTO TAXI RANK ALONG MAIN R	OAD RIGHT TURN INTO HIBBERDENE OLD MAIN RC	DAD ALONG RIGHT TURNS MTWALUME TAXI
1:	2.7	2206LS22067A10	0047684 - MTWALUME TO PORT SHEP	PSTONE	
		DROP AND PICK	UP THEN TURN LEFT INTO PORT SH LEFT TURN INTO REYNOLD STREET	I ROAD PORT SHEPSTONE AND HIBBERDENE TURN HEPSTONE OLD MAIN ROAD ALONG RIGHT TURN IN ALONG LEFT TURN INTO NELSON MANDELA AVEN	TO BAISLY STREET RIGHT TURN INTO CONNOR
		-OR-			
				AN CHURCH ROAD ALONG LEFT TURN INTO NELSC GH ROAD INTO FACTORIES DROP AND PICK BACK I	

K		transport		C A ZETTE		
2		Department:		GAZETTE LGKZNG46-2023-FEB		
		Transport		REGION: ALL		
	AND STORE	Province of KwaZulu-Natal		REGION. ALL		
1)		nber: APP0150500	2)	Gazette Number: LGKZNG46-2023-FEB		
3)	Applicant: ZS N ID NO. 7408100		4)	Applicant Address: P.O BOX 30949		
	Association: Q	DLOQOLO TAXI ASSOCIATION		HIBBREDENE 4186		
5)	Existing Licenc ID NO. NOT APP	e Holder: NOT APPLICABLE PLICABLE	6)	Existing Licence Holder Address: NOT APPLICABLE		
7)	Type of applica	tion: NEW OPERATING LICENCE	8)	Operating Licence Number: NOTAVAILABLE		
9)	Vehicle Type: N	IINIBUS	10)	1 X 15 (SEATED) + 0 (STANDING)		
11)	Region: UGU-O					
12.1	22066V2206LS1	0056319 - UMZINTO TO QOLOQOLO				
12.2		ED TAXI RANK LOAD AND PROCEED WITH P197 0056323 - PORT SHEPSTONE TO QOLOQOLO	AND PROCEED WITH	1 P75 TO QOLOQOLO LOCATION.		
12.2				OAD TO LELLAS DRIFT 5 TO QOLOQOLO LOCATION.		
12.3	_	0056333 - NOMOYI TO UMZINTO				
	FROM APPROV	ED TAXI RANK LOAD AND PROCEED WITH D955	TO LELLOS DRIFT 5	PROCEED WITH D955 TO HELLOS TO UMZINTO TAXI RANK.		
12.4	2206LS2206LS0	0056318 - EMADUNGENI TO DURBAN.				
	FROM EMADUNGENI PICK UP PROCEED WITHI UMGAI ROAD PICK UP PROCEED WITH ROAD P75 PICK UP PROCEED WITH ROAD P197 VIA UMZINTO TAXI RANK DROP OFF ONLY PROCEED WITH P22 PROCEED WITH P23 ROAD VIA SCOTBURGH DROP OFF ONLY PROCEED WITH N2 FREEWAY VIA ISIPINGO THROUGH JOYNER ROAD PROCEED WITH M35 DROP OFF AND LANLY PROCEED WITH M35 DROP OFF ONLY PROCEED WITH PROSPECTON ROAD BACK TO N2 FREEWAY PROCEED WITH M4 FREEWAY TO WARWICK AVENUE IN DURBAN RANK DROP OFF AND LOAD BACK TO EMADUNGENI.					
12.5	2206LS2206LS0	0056320 - DURBAN TO QOLOQOLO.				
	FROM APPROVI	E TAXI RANK LOAD AND PROCEED WITH M4 PR	OCEED WITH N2 SOU	JTH AND PROCEED WITH P197 TO P75 AND QOLOQOLO GET TO		
12.6	2206LS2206LS0	0056322 - TURTON TO QOLOQOLO.				
40.7	_	ED TAXI RANK LOAD AND PROCEED TO SPOFU 0056324 - DURBAN TO NOMOYI	ROAD PROCEED WI	TH LELLOS DRIFT 5 TO QOLOQOLO LOCATION.		
12.7	FROM APPROV			M4 PROCEED N2 SOUTH AND PROCEED WITH P197 TO P75 AND		
12.8	2206LS2206LS0	0056325 - DURBAN TO EMADUNGENI				
	FROM APPROVED TAXI RANK LOAD AND PROCEED WITH M4 PROCEED WITH N2 SOUTH PROCEED WITH P197 TO P75 PROCEED WITH UMGAI ROAD TO MADUNGENI ROAD TO MADUNGENI AREA.					
12.9		0056328 - DADENI TO DURBAN				
		ED TAXI RANK LOAD AND PROCEED WITH D955 NRWICK AVENUE.	PROCEED LELLOS [DRIFT TO P75 PROCEED WITH N2 NORTH PROCEED WITH M4		
12.10	2206LS2206LS0	0056329 - HYMAN TO TURTON				
12.44	_	ED TAXI LOAD PROCEED WITH LELLOS DRIFT 5 0056330 - LELLOS DRIFT TO TURTON	PROCEEWD WITH S	POFU ROAD TO TURTON LOCATION.		
12.11		ED TAXI RANK LOAD PROCEED WITH LELLOS D				
12.12		0056331 - LELLOS DRIFT TO DURBAN	RIFT 5 TO SPOFU RC	AD PROCEED TO TURTON LOCATION.		
		ED TAXI RANK AND PROCEED EITH LELLOS DR ROCEED WITH M4 TO WARWICK TAXI RANK.	IFT 5 PROCEED WITH	D955 BHOBHWENI LOATION PROCEED TO R102 PROCEED WITH		
12.13	2206LS2206LS0	0056332 - EMADUNGENI TO UMGOHA				
			UNGENI ROAD PROC	EED WITH P75 TO P197 PROCEED TO UMHOHA TAXI RANK.		
12.14		0056326 - QOLOQOLO TO SCOTTBURGH				
	TAXI RANK.		UF PROCEED WITH F	P197VIA UMZINTO PROCEED WITH P22 TO P23 TO SCOTTBURGH		
12.15		0056327 - SCOTTBURGH TO QOLOQOLO				
12.16	_	ED TAXI TRANK LOAD PROCEED WITH P23 TO F 10055990 - QOLOQOLO TO UMZINTO.	P22 PROCEED WITH F	P197 TO P75 TO QOLOQOLO LOACTION.		
12.10		NUCSSEE - QUEOQUEO TO DIVIZINTO.	oad P75 Joining UM	IZINTO TAXI RANK DIRECT AND RETURN.		
12.17		10055993 - QOLOQOLO TO PORT SHEPSTONE				
	FROM QOLOQOLO PROCEED WITH P75 PICK AND PROCEED WITH LELLOS DRIFT 5 PICK UP AND PROCEED WITH SPOFU ROAD PICK UP AND PROCEED WITH R102 DIRECT TO PORT SHEPSTONE RANK AND LOAD BACK TO QOLOQOLO.					

transport GAZETTE Department: LGKZNG46-2023-FEB Transport **REGION: ALL** Province of KwaZulu-Natal 12.18 2209WC2206LS00055991 - QOLOQOLO TO DURBAN. FROM QOLOQOLO TAXI RANK PICK UP AND PROCEED WITH P197 ROAD, FROM P19 TO N2 FREEWAY PROCEEDING TO DURBAN JOYNER ROAD DROP OFF ONLY PROCEED TO M35 ROAD DROP OFF ONLY PROCEED WITH PROSPECTON ROAD JOINING OLD MAIN ROAD ISIPINGO JOINING M35 DROP OFF ONLY PROCEED TO R102 DROP OFF ONLY PROCEED WITH HIMALAYA ROAD DROP OFF ONLY PROCEED TO M4 FREEWAY TO DURBAN RANK IN WARWICK AVENUE AND RETURN USING M4 FREEWAY BACK TO N2 DIRECT AND RETURN TO KWA QOLOQOLO. 12.19 2209WC2206LS00055995 - NOMOYI TO DURBAN FROM NOMOYI /SNAGQU PICK UP AND PROCEED WITH D955 ROAD PICK UP PROCEED WITH LELLOS DRIFT 5 PICK UP A PROCEED WITH ROAD P75 PICK UP AND PROCEED WITH ROAD P197 INTO UMZINTO TAXI RANK, DROP OFF ONLY, WITH ROAD P22 JOIN P23 ROAD INTO SCOTTBURGH TAXI RANK DROP OFF ONLY PROCEED WITH N2 FREEWAY INTO ISIPINGO DROP OFF ONLY, PROCEED WITH JOYNER ROADE DROP OFF ONLY PROCEED WITH M35 DROP OFF ONLY, CROSS PROSPECTON ROAD WITH RANA ROAD DROP OFF ONLY PROCEED WITH M35 DROP OFF ONLY CROSS PROSPECTON ROAD WITH RANA ROAD DROP OFF ONLY PROCEED. 12.20 2209WC2209WC00055992 - QOLOQOLO TO TURTON FROM QOLOQOLO PROCEED WITH P75 PICK UP AND PROCEED WITH LELLOS DRIFT 5 PICK UP PROCEED WITH SPOFU ROAD PICK UP AND PROCEED TO TURTON RANK AND LOAD BACK TO QOLOQOLO.

		transport		GAZETTE	
2		Department:			
		Transport			
	Staticary State	Province of KwaZulu-Natal		REGION: ALL	
1)	Application Nur	nber: APP0150503	2)	Gazette Number: LGKZNG46-2023-FEB	
3)	Applicant: ZS N ID NO. 74081004		4)	Applicant Address: P.O BOX 30949	
		n: QOLOQOLO TAXI ASSOCIATION		HIBBREDENE 4186	
5)	Existing Licenc ID NO. NOT APP	e Holder: NOT APPLICABLE PLICABLE	6)	Existing Licence Holder Address: NOT APPLICABLE	
7)	Type of applica	tion: NEW OPERATING LICENCE	8)	Operating Licence Number: NOTAVAILABLE	
9)	Vehicle Type: N		10)	1 X 15 (SEATED) + 0 (STANDING)	
11)	Region: UGU-O	GWINI			
12.1	22066V2206LS1	0056319 - UMZINTO TO QOLOQOLO			
		ED TAXI RANK LOAD AND PROCEED WITH P1		H P75 TO QOLOQOLO LOCATION.	
12.2		0056323 - PORT SHEPSTONE TO QOLOQOLO			
12.3	-	ED TAXI RANK LOAD AND PROCEED WITH R1 0056333 - NOMOYI TO UMZINTO	02 PROCEED SPOFU F	ROAD TO LELLAS DRIFT 5 TO QOLOQOLO LOCATION.	
			55 TO LELLOS DRIFT 5	PROCEED WITH D955 TO HELLOS TO UMZINTO TAXI RANK.	
12.4	_	0056318 - EMADUNGENI TO DURBAN.			
	TAXI RANK DRC ISIPINGO THRO	OP OFF ONLY PROCEED WITH P22 PROCEED UGH JOYNER ROAD PROCEED WITH M35 DR	WITH P23 ROAD VIA SO	ITH ROAD P75 PICK UP PROCEED WITH ROAD P197 VIA UMZINTO COTBURGH DROP OFF ONLY PROCEED WITH N2 FREEWAY VIA ED WITH M35 DROP OFF ONLY PROCEED WITH PROSPECTON ROAD IRBAN RANK DROP OFF AND LOAD BACK TO EMADUNGENI.	
12.5	2206LS2206LS0	0056320 - DURBAN TO QOLOQOLO.			
	FROM APPROVI	E TAXI RANK LOAD AND PROCEED WITH M4 F	PROCEED WITH N2 SO	UTH AND PROCEED WITH P197 TO P75 AND QOLOQOLO GET TO	
12.6		0056322 - TURTON TO QOLOQOLO.			
	_		FU ROAD PROCEED WI	TH LELLOS DRIFT 5 TO QOLOQOLO LOCATION.	
12.7		0056324 - DURBAN TO NOMOYI			
	PROCEED WITH	LELLOS DRIFT 5 TO D955 TO NOMOYI LOCA		M4 PROCEED N2 SOUTH AND PROCEED WITH P197 TO P75 AND	
12.8		0056325 - DURBAN TO EMADUNGENI			
		ED TAXI RANK LOAD AND PROCEED WITH M4 I ROAD TO MADUNGENI AREA.	PROCEED WITH N2 S	OUTH PROCEED WITH P197 TO P75 PROCEED WITH UMGAI ROAD	
12.9		0056328 - DADENI TO DURBAN			
		ED TAXI RANK LOAD AND PROCEED WITH D9 \RWICK AVENUE.	55 PROCEED LELLOS I	DRIFT TO P75 PROCEED WITH N2 NORTH PROCEED WITH M4	
12.10	2206LS2206LS0	0056329 - HYMAN TO TURTON			
10.11		ED TAXI LOAD PROCEED WITH LELLOS DRIFT	T 5 PROCEEWD WITH S	POFU ROAD TO TURTON LOCATION.	
12.11		0056330 - LELLOS DRIFT TO TURTON			
12.12		ED TAXI RANK LOAD PROCEED WITH LELLOS 0056331 - LELLOS DRIFT TO DURBAN	S DRIFT 5 TO SPOFU RO	DAD PROCEED TO TURTON LOCATION.	
		ED TAXI RANK AND PROCEED EITH LELLOS D ROCEED WITH M4 TO WARWICK TAXI RANK.	DRIFT 5 PROCEED WITH	H D955 BHOBHWENI LOATION PROCEED TO R102 PROCEED WITH	
12.13	2206LS2206LS0	0056332 - EMADUNGENI TO UMGOHA			
12.14		ED TAXI RANK LOAD AND PROCEED WITH MA 0056326 - QOLOQOLO TO SCOTTBURGH	ADUNGENI ROAD PROC	CEED WITH P75 TO P197 PROCEED TO UMHOHA TAXI RANK.	
12.14				P197VIA UMZINTO PROCEED WITH P22 TO P23 TO SCOTTBURGH	
40.1-	TAXI RANK.				
12.15		0056327 - SCOTTBURGH TO QOLOQOLO			
12.16	_	ED TAXI TRANK LOAD PROCEED WITH P23 TO 10055990 - QOLOQOLO TO UMZINTO.	J PZZ PROCEED WITH	PT97 TO P75 TO QUEOQUEO LOACTION.	
		ILO TAXI RANK PICK UP AND PROCEED WITH	ROAD P75 JOINING UN	IZINTO TAXI RANK DIRECT AND RETURN.	
12.17		10055993 - QOLOQOLO TO PORT SHEPSTONE			
	FROM QOLOQOLO PROCEED WITH P75 PICK AND PROCEED WITH LELLOS DRIFT 5 PICK UP AND PROCEED WITH SPOFU ROAD PICK UP AND PROCEED WITH R102 DIRECT TO PORT SHEPSTONE RANK AND LOAD BACK TO QOLOQOLO.				

transport GAZETTE Department: LGKZNG46-2023-FEB Transport **REGION: ALL** Province of KwaZulu-Natal 12.18 2209WC2206LS00055991 - QOLOQOLO TO DURBAN. FROM QOLOQOLO TAXI RANK PICK UP AND PROCEED WITH P197 ROAD, FROM P19 TO N2 FREEWAY PROCEEDING TO DURBAN JOYNER ROAD DROP OFF ONLY PROCEED TO M35 ROAD DROP OFF ONLY PROCEED WITH PROSPECTON ROAD JOINING OLD MAIN ROAD ISIPINGO JOINING M35 DROP OFF ONLY PROCEED TO R102 DROP OFF ONLY PROCEED WITH HIMALAYA ROAD DROP OFF ONLY PROCEED TO M4 FREEWAY TO DURBAN RANK IN WARWICK AVENUE AND RETURN USING M4 FREEWAY BACK TO N2 DIRECT AND RETURN TO KWA QOLOQOLO. 12.19 2209WC2206LS00055995 - NOMOYI TO DURBAN FROM NOMOYI /SNAGQU PICK UP AND PROCEED WITH D955 ROAD PICK UP PROCEED WITH LELLOS DRIFT 5 PICK UP A PROCEED WITH ROAD P75 PICK UP AND PROCEED WITH ROAD P197 INTO UMZINTO TAXI RANK, DROP OFF ONLY, WITH ROAD P22 JOIN P23 ROAD INTO SCOTTBURGH TAXI RANK DROP OFF ONLY PROCEED WITH N2 FREEWAY INTO ISIPINGO DROP OFF ONLY, PROCEED WITH JOYNER ROADE DROP OFF ONLY PROCEED WITH M35 DROP OFF ONLY, CROSS PROSPECTON ROAD WITH RANA ROAD DROP OFF ONLY PROCEED WITH M35 DROP OFF ONLY CROSS PROSPECTON ROAD WITH RANA ROAD DROP OFF ONLY PROCEED. 12.20 2209WC2209WC00055992 - QOLOQOLO TO TURTON FROM QOLOQOLO PROCEED WITH P75 PICK UP AND PROCEED WITH LELLOS DRIFT 5 PICK UP PROCEED WITH SPOFU ROAD PICK UP AND PROCEED TO TURTON RANK AND LOAD BACK TO QOLOQOLO.

	transport Department: Transport Province of KwaZulu-Natal		GAZETTE LGKZNG46-2023-FEB REGION: ALL			
1)	Application Number: APP0150504	2)	Gazette Number: LGKZNG46-2023-FEB			
3)	Applicant: PP DLAMINI ID NO. 7801045294083 Association: GAMALAKHE TAXI OWNERS ASSOCIATION	4)	Applicant Address: P O BOX 1663 MANABA BEACH			
5)	Existing Licence Holder: NOT APPLICABLE ID NO. NOT APPLICABLE	6)	4276 Existing Licence Holder Address: NOT APPLICABLE			
7)	Type of application: NEW OPERATING LICENCE	8)	Operating Licence Number: NOTAVAILABLE			
9)	Vehicle Type: MINIBUS	10)	1 X 15 (SEATED) + 0 (STANDING)			
11)	Region: UGU-OGWINI					
12.1	2206EX22067A00055114 - GAMALAKHE TO PORT SHEPSTONE VIA SHELLY BEACH ROUTE DESRIPTION: FROM GAMALAKHE TOWNSHIP, OUR TAXIS PROCEED STRAIGHT TO ST MICHAELS USING KNOX GORE ROAD, TURN LEFT ONTO MARINE DRIVE, PROCEED TO R820, TURN RIGHT ONTO R012, TURN LEFT ONTO BAZLEY STREET, TURN RIGHT ONTO REYNOLD STREET, TURN LEFT ONTO DENNIS SHEPSTONE STREET AND BACK, TURN LEFT ONTO RYDER STREET, TURN LEFT ONTO MAZLEY STREET, TURN LEFT ONTO BAZLEY STREET, TURN LEFT ONTO BAZLEY STREET, TURN LEFT ONTO BAZLEY AND BACK, TURN LEFT ONTO ALBERVILLE ROAD, TURN LEFT ONTO MAZINE MULL ROAD /OLD DURBAN ROAD, TURN RIGHT ONTO N2 AND BACK, TO R102, TURN LEFT ONTO MAIN HARDING THROUGH ESCOMBE STREET, TURN RIGHT ONTO REYNOLD STREET OR STRAIGHT TO AIKEN STREET, TURN LEFT ONTO R102/ N2, TURN LEFT ONTO R620 BACK TO GAMALAKHE USING THE ROUTE MENTIONEL ABOVE.					
	STOPPING POINTS. FROM GAMALAKHE TOWNSHIP, INKULU, EMQOLOMBENI, QINABOUT, ESIGEDLENI, KWAXABA AND THEMBELIHLE PICKING AND DROPPING OFF PASSENGERS IN THE FOLLOWING AREA:- ST MICHAELS, SURF BAY, MYOLA, BEAXH TERMINUS, DAWN VIEW, OLD MAC DONALD, SHELLY BEACH, DRIVE IN NASH SERVICE STATION, ESAVIDI TECHNICAL COLLEGE, ZEBRA-MBANGO VALLEY, OGWINI REGIONAL OFFICE, PICKS PAY, PORT SHEPSTONE PROVINCIAL HOSPITAL, PORT SHEPSTONE FOST OFFICE SHOPRITE CHECKERS, O.K. FURNITURE STORE, PORT SHEPSTONE HIGH SCHOOL, PORT SHEPSTONE JUNIOR PRIMARY, PORT SHEPSTONE SENIOR PRIMARY, SUID-NATAL HOERSKOOL, SUID-NATAL PRIMERE SKOOL, POR' SHEPSTONE PRIMARY, PORT SHEPSTONE SECONDARY SCHOOL, JAI HINDU PRIMARY, R.A. ENGAR PRIMARY, MARBURG PRIMARY, MERLEWOOD PRIMARY, MERLEWOOD SECONDARY, MARBURG SECONDARY, MERLEWOOD PRIMARY AND MERLEWOOD PRE-PRIMARY SCHOOL. DECISION: APPROVED.					
	2206EX22067A00056412 - GAMALAKHE TO PORT SHEPSTONE ROUTE DESCRIPTION: FROM GAMALAKHE TOWNSHIP, TURN LEFT ONTO IZOTSHA/ OLD MAIN BUSHVALE ROAD, TURN RIGHT ONTO R102, TURN LEFT ONTO MAIN HARDING ROAD TO ESCOMBE STREET, TURN RIGHT ONTO AIKEN STREET, TURN LEFT ONTO REYNOLD STREET, TURN LEFT ONTO BAZLEY STREET, TURN RIGHT ONTO NZ/RIOLZ, TURN LEFT ONTO RE20, TURN LEFT ONTO MARINE DRIVE, TURN LEFT TO MAGATE TOWN, TURN RIGHT ONTO BAZLEY STREET, TURN ROAD, PROCEED ONTO WARTSKI DRIVE, PROCEED TO ROOSEVELDT ROAD, TURN LEFT ONTO TEDDER ROAD AND BACK, TURN LEFT ONTO BOBBY LOCK ROAD, TURN ONTO LOUIS BOTH AVENUE, TURN LEFT ONTO ILEFT ONTO REDOBBY LOCK ROAD, AND TURN RIGHT ONTO BUSHVALE ROAD OR FROM BOBBY LOCK ROAD TURN RIGHT TO LINKS ROAD, PROCEED TO BOBBY LOCK ROAD, AND TURN RIGHT ONTO BUSHVALE ROAD OR FROM BOBBY LOCK ROAD TURN RIGHT TO LINKS ROAD, TURN LEFT TO TEDDER ROAD, PROCEED TO ALEXANDER ROAD, TURN LEFT ONTO BUSHVALE ROAD OR GAMALAKHE OR BACK TO PORT SHEPSTONE. STOPPING POINTS: PICK UP AND DROP OF PASSENGERS FROM THE FOLLOWING AREAS: GAMALAKHE TOWNSHIP, INKULU, QINABOUT, ESIGEDLENI, KWAXABA, EMQOLOMBENI, MARBURG, PORT SHEPSTONE TOWN, ZEBRA / MBANGO VALLEY, OGWINI REGIONAL OFFICE, NASH SERVICE STATION, PORT SHEPSTONE / ESAVIDI TECHNICAL. COLLEGE, PORT SHEPSTONE HOSPITAL, PICK 'N PAY, PORT SHEPSTONE POST OFFICE, O.K. FURNITURE, SHOPRITE CHECKERS, OLD MAC DONALD, DAWN VIEW, BEACH TERMINUS, MYOLA, SURF BAY, ST MICHAEL'S SHELLY BEACH, ESKOM, IVUNGU, IKOMITI EZINYONINI, MANABA FEDERATED TIMBERS, BP GARAGE, ENGINE GARAGE, SPAR SUPERMARKET, MANABA, ENKONGWENI, MARGATE TOWN, CHECKERS, SHOPRITE TOWN, CHECKERS, SHOPRITE CHECKERS, OHECKERS, MARGATE PRIMARY, MARGATE ENKONGWENI, MARGATE TOWN, CHECKERS, SHOPRITE TOWN, CHECKERS, SHOPRITE CHECKERS, OHECKERS, MARGATE PRIMARY, MARGATE ARPORT, SOUTH COAST ACADEMY, WARGAXAE, ZINSIMBIN/ LUSTRE					
12.3	PLATING, KWAMALANDELA, MARGATE EXTENSION 3&7. 2206EX22067A00056413 - GAMALAKHE TO PORT SHEPSTONE VIA IZOTSHA FROM GAMALAKHE TOWNSHIP PROCEED TO LAMALIA, TURN LEFT ONTO IZOTSHA/ BUSHVALE ROAD, PROCEED TO MARBURG, TURN LEFT ONTO HARDING ROAD/ N2 AND BACK, TURN LEFT ONTO UMZIMKHULU SUGAR MILL ROAD, TURN RIGHT ONTO ALBERSVILLE ROAD, TURN RIGHT ONTO HARDING ROAD/ N2 AND BACK, TURN RIGHT ONTO ALBERSVILLE ROAD, PROCEED ONTO REYNOLD STREET, TURN RIGHT ONTO BACK, TURN RIGHT ONTO ALBERSVILLE ROAD, PROCEED ONTO REYNOLD STREET, TURN RIGHT ONTO DENNIS PORT SHEPSTONE STREET, PROCEED TO MARINE DRIVE AND BACK, TURN RIGHT ONTO REYNOLD STREET, TURN LEFT ONTO BAZLEY STREET, TURN LEFT ONTO R102, TURN LEFT ONTO R102, TURN LEFT ONTO AIKEN STREET AND TURN LEFT ONTO ESCOMBE STREET AND BACK TO GAMALAKHE. STOPPING POINTS: GAMALAKHE - MARGATE TAXI OWNERS ASSOCIATION'S TAXIS TRANSPORT PASSENGERS FROM GAMALAKHE TOWNSHIP, IMKULU, QINABOUT, ESIGEDLENI, EMQOLOMBENIAND THEMBALIHLE FULL OF PASSENGERS PICKING AND DROPPING OF PASSENGERS IN THE FOLLOWING AREA IZOTSHA, EMNQAMULEZWENI, SKOGHEIM, MARBURG BATES AND PORT SHEPSTONE TOWN, PICK AND DROP OFF LEARNERS AT MARBURG SECONDARY, MELERWOOD SECONDARY, PORT SHEPSTONE SECONDARY, PORT SHEPSTONE JUNIOR AND SENIOR PRIMARY, A ENGAR PRIMARY, PORT SHEPSTONE PRIMARY, JAI HINDU PRIMARY, PORT SHEPSTONE SECONDARY, PORT SHEPSTONE JUNIOR AND SENIOR PRIMARY, SUID-NATAL HOERSKOOL. PORT SHEPSTONE PROVINCIAL HOSPITAL, PORT SHEPSTONE HIGH SCHOOL, PICK 'N PAY, PORT SHEPSTONE POST OFFICE, O.K. FURNITURE, SHOPPITE CHECKERS AND BACK TO GAMALAKHE TOWNSHIP.					
12.4	2206EX22067A00056418 - GAMALAKHE VIA MARGATE TO PORT SHEF MARGATE - GAMALAKHE TAXI OWNERS ASSOCIATION TAXIS FROM MARGATE USING MARINE DRIVE, TURN RIGHT ONTO ERAMUS ROAL ALEXANDER ROAD, TURN RIGHT ONTO TEDDER STREET, PROCEED ROAD, PROCEED TO ROOSEVELDT STREET, WARSTKI DRIVE, TURN LEFT ONTO BAZLEY STREET, TURN RIGHT ONTO CONNER STREET, STREET, AND BACK TO RYDER STREET, TURN RIGHT ONTO CONSER STREET, STREET, TURN LEFT ONTO MBANUO VALLEY ROAD AND BACK, TUR ROAD, TURN RIGHT ONTO N2 AND BACK. TURN LEFT ONTO MAIN H THE SAME ROUTE AS MENTIONED ABOVE. STOPPING POINTS: OUR PASSENGERS FROM THE FOLLOWING AREAS: CHECKERS, PRIDE A CHECKERS, MARGATE SPORTS SCHOOL, MARGATE PRE - PRIMARP MARGATE AIRPORT, EZIMSIMBINI, JLUSTRE PLATINU, KWAMALANDD EZINYOWINI, KOMITI, ST MICHAEL'S, SURF BAY, ESKOM, SHELLY BE SERVICE STATION, PORT SHEPSTONE/ESVIDI TECHNICAL COLLEGE N'PAY, PORT SHEPSTONE HIGH SCHOOL, PORT SHEPSTONE PROV SENIOR PRIMARY, SUID NATAL HOER SKOOL, PORT SHEPSTONE PROV SENIOR PRIMARY, SUID NATAL HOER SKOOL, PORT SHEPSTONE SID JAHINDU, MARBURG PRIMARY, MERLERWOOD PRIMARY, MERLEW BACK TO MARGATE USING THE ABOVE MENTIONED ROUTE. DECISI	THEIR PICK UP D, PROCEED TO D TO LOUIS BOTT I LEFT ONTO R6 TURN LEFT ON NBE STREET, TUI N LEFT ONTO A ARDING ROAD, F TAXIS FROM OI ND PRIDE, MARY (, VILLAGE OF H ELA, KWAGXAGS EACH, MYOLA, BI E, DUWINI REGIC INCIAL HOSPITA ENIOR PRIMARY OOD PRE/PRIMA	POINT IN MARGATE TOWN PICK UP PASSENGERS FROM WARSTKI DRIVE, ROOSEVELDT STREET, TURN RIGHT ONTO HA AVENUE, LINKS ROAD, BOBBY LOCK AND BACK TO PETER 20, PROCEED TO MARINE DRIVE, TURN RIGHT ONTO R102, TURN TO REYNOLD STREET, TURN LEFT ONTO DENNIS SHEPSTONE RN LEFT ONTO ROBINSON STREET, TURN LEFT ONTO REYNOLD LBERSVILLE ROAD, TURN LEFT ONTO UMZIMKHULU/OLD DURBAN PROCEED TO ESCOMBE STREET, RETURN TO MARGATE USING UR PICK UP POINTS IN MARGATE PICK UP AND DROP OFF GATE TOWN, MARGATE POLICE STATION, PICK 'N PAY, SHOPRITE APPINESS, MARGATE PRIVATE HOSPITAL, EXTENSION 3&7, (A, SOUTH COAST ACADEMY, ENKONGWENI, MANABA, EACH TERMINUS, DRIVE INN, DAWN VIEWOLD MAC DONALD, NASH DNAL OFFICE, OSLO BEACH, /ZEBRA/ UMBAUGO VALLEY, PICK L, PORT SHEPSTONE JUNIOR PRIMARY, PORT SHEPSTONE ', PORT SHEPSTONE PRIMARY, MARBURG SECONDARY, AND			

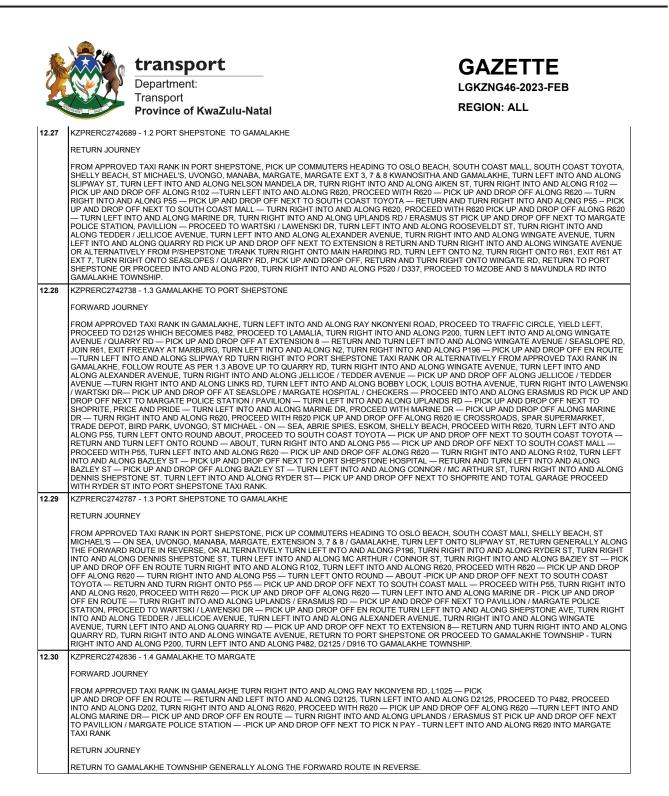
1	1			
		transport		GAZETTE
- QZ		Department:		LGKZNG46-2023-FEB
		Transport Province of KwaZulu-Natal		REGION: ALL
	ALL			
12.5		0055111 - GAMALAKHE TO MARGATE.		
	TURN LEFT ON PASS SEASLOP MARINE DRIVE, SHEPSTONE ST ONTO MBANGO	O LOUIS BOTHA AVENUE, TURN RIGHT ES, PROCEED TO WARTSKI DRIVE, THR TURN RIGHT ONTO R102, TURN LEFT O REET AND BACK, TURN LEFT ONTO RYU VALLEY ROAD AND BACK TO ALBERSVI	HVALE ROAD, TURN LEFT INTO BOBBY LOCK, TU INTO BOBBY LOCK, TURN, RIGHT ONTO LINKS F OUGH ERASMUS ROAD, TURN RIGHT ONTO MAI YTO BAZLEY STREET, TURN LEFT ONTO REYNC DER STREET, TURN RIGHT ONTO ESCOMBE STF LLE ROAD, TURN LEFT ONTO UMZIMKHULU SUC IARDING ROAD OR PROCEED TO R102 AND BAC	ROAD, TURN RIGHT ONTO ROOSEVELDT ROAD, RINE DRIVE, PROCEED TO R620 THROUGH TO DLD STREET, TURN LEFT ONTO DENNIS REET, TURN LEFT ONTO REVNOLD, TURN LEFT GAR MILL ROAD PROCEED TO MARBURG, TURN
	STOPPING POIN	ITS.		
	UP AND DROPP HOSPITAL MARY STATION, VILLA EZINYONINI, IVU SERVICE STATI PAY, PORT SHE SHEPSTONE HI SHEPSTONE PF	ING OFF PASSENGERS IN THE FOLLOW SATE SPORT SCHOOL, MARGATE PRE-F GE OF HAPPINESS, CHECKERS, PICK N INIGU, IKOMITI ST MICHAEL'S SURF BAY DN, PORT SHEPSTONE / ESAVIDI TECHI PSTONE PROVINCIAL HOSPITAL, PORT 3H SCHOOL, PORT SHEPSTONE JUNIOF IMARY SCHOOL, PORT SHEPSTONE SE OL, R.A ENGAR PRIMARY SCHOOL, MEF	SIGEDLENI, EMQOLOMBENI, ESIKHALENI, THEM NG AREA: MARGATE EXTENSION 3&7, EZINSIM RIMARY SCHOOL, MARGATE PRIMARY SCHOOL PAY, SHOPRITE CHECKERS, KWAMALANDELA, I SHELLY BEACH, MYOLA BEACH TERMINUS, OL IICAL COLLEGE, OGWINI REGIONAL OFFICE, OS SHEPSTONE POST OFFICE, SHOPRITE CHECKE PRIMARY SCHOOL, PORT SHEPSTONE SENIOF CONDARY SCHOOL, JAIHINDU PRIMARY SCHOOL (LEWOOD SECONDARY SCHOOL, MERLEWOOD	3// LUSTRE PLATING, MARGATE PRIVATE ., SOUTH COAST ACADEMY, MARGATE POLICE KWAGXAGXA, ENKONGWENI, MANABA, D MAC DONALD, DRIVE-IN, DAWN VIEW, NASH LO BEACH, ZEBRAMBANGO VALLEY, PICK 'N RS IN PORT SHEPSTONE TOWN, PORT PRIMARY, SUID-NATAL HOERSKOOL, PORT L, MARBURG SECONDARY SCHOOL, MARBURG
12.6	2206EX2206EZ0	0056417 - GAMALAKHE VIA MARGATE VI	A IVUNGU/ST MICHAEL/SHELLY BEACH/IZOTSHA	A ROUTE DESCRIPTION:
	ESKOM, SHELLY TO WARSTKI DF LOCK AND BACI ASSOCIATION'S QIMAABOUT, ES HAPPINESS, MA	Y BEACH AND BACK STILL USING MARIN NVE ONTO ROOSEVELDT STREET PICKI (, USING THE SAME ROUTE AS MENTIOI TAXIS PICK UP AND DROP OFF PASSEN IGEDLENI, KWAXABA, ST MICHAELS, SF RGATE PRIVATE HOSPITAL, MARGATE : U, LUSTRE PLATING OR VIA ZOTSHA US	NTO LAMALIA STRAIGHT TO ST MICHAEL'S, TUF E DRIVE, TURN LEFT INTO MARGATE TOWN, TU NG UP AND DROPPING OF PASSENGERS, PROC VED - ABOVE BACK TO GAMALAKHE TOWNSHIP IGERS FROM GAMALAKHE TOWNSHIP, INKULU, IELLY BEACH, IVUNGU EZINYONINI, MANABA, EN SPORT SCHOOL, MARGATE PRE-PRIMARY, MAR ING BUSHYVALE ROAD ZOTSHA, TURN RIGHT C	RN RIGHT ONTO ERASMUS ROAD, PROCEED SEED ONTO TEDDER STREET, ACROSS BOBBY STOPPING POINTS: MARGATE - GAMALKHE THEMBALIHLE, EMQOLOMBENI, ENSAMUWINI, IKONGWENI, MARGATEIN TOWN, VILLAGE OF IGATE PRIMARY, SOUTH COAST ACADEMY,
12.7	KZPRERC27249	3/1 - 1.4 GAMALAKHE TO MARGATE		
	ALTERNATE RO	UTE 2		
	FORWARD JOU	RNEY		
	ALONG D202, TI 5 / VIENNA DR. I UVONGO — TUI OFF EN ROUTE SEASLOPES RD TURN LEFT INTO INTO AND ALON COLLINGWOOD RETIEF ST 67 — MC CULLUM RD AND ALONG TEDDEF DROP OFF NEX PUBLIC LIBRAR NORTH DR — P 2 — 82 AND BAC	JRN LEFT INTO AND ALONG HILLSIDE CI 30ND AVE / TURN RIGHT INTO AND ALO NR RIGHT INTO AND ALONG WADEBRID RETURN TO UVONGO DR TURN RIGHT I , TURN LEFT INTO AND ALONG BAUHAN D AND ALONG AZALEA ST 9, 93, TURN LE G WINGATE AVE, TURN LEFT INTO AND 184 44, TURN LEFT INTO AND ALONG RO 29, TURN LEFT INTO AND ALONG RO 89 — 1, TURN RIGHT INTO AND ALONG 1000 TUREN ST, TURN LEFT INTO AND ALONG 1000 TURN RIGHT INTO AND ALONG NORT 1000 TURN LEFT INTO AND ALONG NORT 1000 TURN LEFT INTO AND ALONG NORTH ALONG WARTSKI DR PICK UP AND DF	ROUTE AS PER 1.4 ABOVE UP TO R620 AT ST M RESC., NOLANGENI RD 5 — 84, FAIRWAY 1— 17 NG MARINE DR, TURN RIGHT INTO AND ALONG SE RD, TURN LEFT INTO AND ALONG PIONEER F NTO AND ALONG R620 PICK UP AND DROP OFF INTO AND ALONG FLAMBOYANT AVE — PICI ALONG ALEXANDER AVE PICK UP AND DROP OALLY RD 36 —42 PICK UP AND DROP OFF EN RC SEVELDT ST, TURN LEFT INTO AND ALONG VAN LAWENSKI DR, TURN LEFT INTO AND ALONG VAN LAWENSKI DR, TURN LEFT INTO AND ALONG VAN LAWENSKI DR, TURN LEFT INTO AND ALONG VAN IN LEFT INTO AND ALONG MUNROE AVE 2 — 28 1 DR 26, TURN LEFT INTO AND ALONG STURTGI E OF HAPPINESS — OR TURN RIGHT INTO ND 27 -2, PROCEED TO SEAVIEW RD 67 - 24, TU KOP OFF NEXT TO SHOPRITE — TURN RIGHT INTO	TO VENICE DR / BERON DR / GRINDEWALD DR OSTEN DR 28, 32 – PICK UP AND DROP OFF AT D/UVONGO DR / D687 — PICK UP AND DROP ALONG R620 — TURN RIGHT INTO AND ALONG VLEFT INTO AND ALONG BAUHANIA AVE 15, K UP AND DROP OFF EN ROUTE TURN LEFT FF EN ROUTE — PROCEED INTO AND ALONG DITE — TURN RIGHT INTO AND ALONG PIET NIEKERK ST, TURN RIGHT INTO AND ALONG CONARD ST / BERMAN RD, TURN RIGHT INTO SOTHA AVE 2 — 26, TURN LEFT INTO AND PICKUP AND DROP OFF NEXT OT MARGATE JESSE DR, TURN LEFT INTO AND ALONG ALONG JENKINS, PROCED TO CAMPBELL RD INR RIGHT INTO AND ALONG VALLEY RD, TURN
	RETURN ROUTE			
12.8		MALAKHE TOWNSHIP GENERALLY ALON 33 - 1.5 GAMALAKHE TO SOUTH COAST		
12.0	FORWARD ROU		*// \	
	FROM APPROVI ROAD, AT THE T ALONG P200, TU PICK UP AND DI	ED TAXI RANK IN GAMALAKHE, TURN LE RAFFIC CIRCLE, YIELD LEFT, PROCEED JRN RIGHT INTO AND ALONG P55, PROC ROP OFF NEXT TO SOUTH COAST TOYO 'O SOUTH COAST MALL PICK UP AND DI	FT INTO AND ALONG RAY NKONYENI ROAD, PRO INTO AND ALONG D2125 WHICH BECOMES P48 EED WITH P55, TURN RIGHT ONTO ROUND ABC TA — RETURN AND TURN LEFT ONTO ROUND – ROP OFF ZONE — PICK UP AND DROP OFF AT S	2, PROCEED WITH P482, TURN LEFT INTO AND DUT, TURN LEFT TO SOUTH COAST TOYOTA — – ABOUT, TURN RIGHT INTO AND ALONG P55,
		IL I MALAKHE TOWNSHIP GENERALLY ALON	IG THE FORWARD ROUTE IN REVERSE	
12.9		82 - 1.6 GAMALAKHE TO SHELLY BEACH	S ET OKWARD NOUTE IN NEVENOE.	
	FORWARD JOU	RNEY		
	AT TRAFFIC, CI ALONG R620 — ZONE.	RCLE YIELD LEFT, PROCEED TO D2125 V PICK UP AND DROP OFF NEXT TO ST M	P, TURN LEFT INTO AND ALONG RAY NKONYEN VHICH BECOMES P482, PROCEED WITH P482, C CHAEL'S — ON — SEA, ABRIE SPIES, ESKOM AN	ROSS P200 ONTO D202, TURN LEFT INTO AND
	RETURN JOURN	IEY		
	RETURN TO GA	MALAKHE TOWNSHIP GENERALLY FOLL	OWING THE FORWARD ROUTE IN REVERSE.	

1		4	<u> </u>
M		transport	GAZETTE
4		Department:	LGKZNG46-2023-FEB
- 5		Transport	REGION: ALL
	ANTING STOR	Province of KwaZulu-Natal	
12.10	KZPRERC27406	31 - 1.7 GAMALAKHE TO EXT 3, 7 & 8	
	FORWARD JOUI	RNEY	
	TRAFFIC CIRCLI PROCEED WITH LEFT INTO AND AVE, TURN LEF FLAMBOYANT A	E YIELD LEFT, PROCEED INTO AND ALON P200, TURN LEFT INTO AND ALONG BOB ALONG WARTSKI DR / ROOSEVELDT ST - I INTO AND ALONG ALEXANDER AVENUE VE, AZALEA ST 9, 93, BAUHANIA AVE 15,	T INTO AND ALONG RAY NKONYENI ROAD, PROCEED WITH RAY NKONYENI ROAD, AT G D2125 WHICH BECOMES P482, PROCEED WITH P482, TURN RIGHT INTO AND ALONG P200, BY LOCK, PROCEED TO SHEPSTONE AVENUE - PICK UP AND DROP OFF EN ROUTE - TURN - PICK UP AND DROP OFF EN ROUTE TURN RIGHT INTO AND ALONG TEDDER / JELLICOE TURN RIGHT INTO AND ALONG WINGATE AVENUE, TURN RIGHT INTO AND ALONG 'URN LEFT INTO AND ALONG FIR AVE 10, TURN RIGHT INTO AND ALONG BAUHANIA AVE 45, (UP AND DROP OFF EN ROUTE TURN LEFT TO KWAMASINENGE / EXTENSION 8.
	RETURN ROUTE	1	
	RETURN TO GA	MALAKHE TOWNSHIP GENERALLY ALONG	THE FORWARD ROUTE IN REVERSE.
12.11	KZPRERC27407	78 - 1.1 GAMALAKHE TO MARGATE	
	FORWARD ROU	TE	
	THE TRAFFIC CI BUSHYVALE RD ROUTE TURN LE LEFT INTO AND PROCEED WITH	RCLE YIELD LEFT, PROCEED INTO AND A , TURN LEFT INTO AND ALONG BOBBY LC EFT INTO AND ALONG LOUIS BOTHA AVE, ALONG TEDDER AVE, TURN RIGHT INTO WARTSKI DR PICK UP AND DROP OFF NI	, TURN LEFT INTO AND ALONG RAY NKONYENI RD, PROCEED WITH RAY NKONYENI RD, AT LONG D2125 WHICH BECOMES P482, PROCEED WITH P482, TURN RIGHT INTO AND ALONG ICK, TURR RIGHT INTO AND ALONG TEDDER AVE AND BACK PICK UP AND DROP OFF EN TURN RIGHT INTO AND ALONG BOBBY LOCK, TURN RIGHT INTO AND ALONG LINKS RD, TURN AND ALONG ROOSEVELDT ST, PASS SEASLOPE PICK UP AND DROP OFF AT SEASLOPE XTT TO MARGATE HOSPITAL AND SHOPRITE CHECKERS - TURN RIGHT INTO AND ALONG XX T OXARGATE HOSPITAL AND SHOPRITE CHECKERS - TURN RIGHT INTO AND ALONG XX N PAY TURN LEFT INTO MARGATE / EMOYENI TAXI RANK.
	RETURN JOURN	IEY	
	RETURN TO GA	MALAKHE TOWNSHIP GENERALLY ALONG	G THE FORWARD ROUTE IN REVERSE.
12.12	KZPRERC27408	27 - 1.2 GAMALAKHE TO PORT SHEPSTON	IE / SHELLY BEACH
	FORWARD ROU	TE	
	WITH R620 PICK OFF NEXT TO P TURN LEFT INT SHEPSTONE JU	LUP AND DROP OFF ALONG R620 TURN F ORT SHEPSTONE HIGH SCHOOL, PORT S O AND ALONG REYNOLDT ST, TURN LEFT NIOR / SENIOR PRIMARY, SUID NATAL HI	ST MICHAEL'S USING KNOX GORE RD, TURN LEFT INTO AND ALONG MARINE DR, PROCEED IGHT INTO AND ALONG R102, TURN LEFT INTO AND ALONG BAZLEY ST PICK UP AND DROP HEPSTONE HOSPITAL, HIBISCUS HOSPITAL, TURN RIGHT INTO AND ALONG CONNOR ST, INTO AND ALONG DENNIS SHEPSTONE ST PICK UP AND DROP OFF NEXT TO PORT IS SCHOOL RETURN AND TURN LEFT INTO AND ALONG RYDER ST PICK UP AND DROP OFF O AND ALONG ESCOMBE ST / NELSON MANDELA DR, TURN RIGHT INTO PORT SHEPSTONE
	RETURN JOURN	IEY	
	RETURN TO GA	MALAKHE TOWNSHIP GENERALLY ALONG	THE FORWARD ROUTE IN REVERSE.
12.13	KZPRERC27408	76 - 1.3 GAMALAKHE TO PORT SHEPSTON	E
	FORWARD ROU	TE	
	EMQOLOMBENI INTO AND ALON LEFT INTO AND	NSANGWINI, MADLALA, OKHALWENI, TH G L1025 AND BACK TO D916, AT THE TRA	IT INTO AND ALONG RAY NKONYENI RD, (D916) PICK UP AND DROP OFF AT LNKULU, AFENI, QINABOUT, MSIKABA, RETURN AND PROCEED INTO AND ALONG D916, TURN LEFT FFIC CIRCLE YIELD LEFT, PROCEED INTO AND ALONG D2125, WHICH BECOMES P482, TURN ROUTE TURN RIGHT INTO AND ALONG N2, TURN LEFT INTO AND ALONG MAIN HARDING RD
	RETURN JOURN	ΙΕΥ	
	RETURN TO GA	MALAKHE TOWNSHIP GENERALLY ALONO	G THE FORWARD ROUTE IN REVERSE.
12.14	KZPRERC27409	25 - 1.4 GAMALAKHE TO PORT SHEPSTON	E
	FORWARD ROU	TE	
	PROCEED TO D ROUTE PROCEE HLANGANANI PI LEFT INTO AND NEXT TO JAI HIM BACK PICK UP A AND ALONG DE	2125 WHICH BECOMES P482, PROCEED T ED WITH BUSHYVALE RD, TURN LEFT INT RIMARY / MERLEWOOD PRE- PRIMARY, M ALONG UMZIMKHULU SUGAR MILL RD (P ID AND PORT SHEPSTONE SECONDARY IND DROP OFF NEXT TO PORT SHEPSTO NNIS SHEPSTONE ST - PICK UP AND DRO	I INTO AND ALONG RAY NKONYENI RD (D916), AT THE TRAFFIC CIRCLE YIELD LEFT, O LAMALIA, TURN LEFT INTO AND ALONG BUSHYVALE RD PICK UP AND DROP OFF EN D AND ALONG N2 AND BACK PICK UP AND DROP OFF NEXT TO MERLEWOOD SECONDARY, ARBURG SECONDARY, MARBURG PRIMARY, RA ENGAR PRIMARY, JAI HIND PRIMARY TURN 464), TURN RIGHT INTO AND ALONG PELICAN / ALBERSVILLE RD PICK UP AND DROP OFF PROCEED WITH ALBERSVILLE RD, TURN RIGHT INTO AND ALONG MBANGO VALLEY RD AND VE PRIMARY - TURN RIGHT INTO AND ALONG MEMORIAL / REYNOLDT ST, TURN RIGHT INTO P OFF NEXT TO PORT SHEPSTONE JUNIOR / SENIOR PRIMARY, SUID - NATAL HIGH SCHOOL – ROCEED INTO PORT SHEPSTONE TAXI RANK.
	RETURN JOURN	ΙΕΥ	
	RETURN TO GA	MALAKHE TOWNSHIP GENERALLY ALONG	THE FORWARD ROUTE IN REVERSE.

		transport Department: Transport Province of KwaZulu-Natal	GAZETTE LGKZNG46-2023-FEB REGION: ALL				
12.15	FORWARD ROUT	4 - 1, 5 GAMALAKHE TO MARGATE / IZOTSHA / IVUNGU /	ST MICHAELS / SHELLY BEACH				
	FROM APPROVE NSANGWINI, QIN AT MSIKABA, TUI ONTO D21251 / F ALONG R620 / M/ ALONG P196 PIC SHELLY BEACH I INTO AND ALONG CHECKERS, MAF TURN RIGHT ON	D TAXI RANK IN GAMALAKHE, TURN RIGHT INTO AND A ABOUT, ESIGEDLENI, KWAXABA, KWAMADLALA USING RN RIGHT ONTO P55, TURN RIGHT ONTO R620, PROCEE 482, TURN LEFT ONTO P200 PICK UP AND DROP OFF EI ARINE DR, OR ALTERNATIVELY FROM LZOTSHA PROCE K UP AND DROP OFF EN ROUTE TURN RIGHT ONTO R11 PICK UP AND DROP OFF OPPOSITE ESKOM, SURF BAY, 3 UPLANDS / ERASMUS RD PICK UP AND DROP OFF OP GATE PRIVATE HOSPITAL - PROCEED ONTO WARTSKI	LONG D916 - PICK UP COMMUTERS AT LNKULU, GUGULETHU, EMQOLOMBENI, D916, RETURN AND TURN LEFT INTO AND ALONG L1025 PICK UP COMMUTERS ED TO MARGATE / EXT 3, 7 & 8 OR ALTERNATIVELY FROM D916 PROCEED WROUTE TURN RIGHT ONTO R39 / P55 / LZOTSHA RD, TURN RIGHT INTO AND ED WITH P200, TURN RIGHT INTO AND ALONG N2, TURN LEFT INTO AND 22, TURN LEFT ONTO R620 – PICK UP AND DROP OFF EN ROUTE PROCEED TC ST MICHAEL'S, LVUNGU, MANABA TURN LEFT ONTO MRINE DR, TURN RIGHT POSITE OLD PRICE AND PRIDE, MARGATE POLICE STATION, PICK N PAY, / LAWENSKI DR - TURN LEFT ONTO ROOSEVELDT / TEDDER / JELLICOE AVE, EFT ONTO LOUIS BOTHA AVE, TURN RIGHT ONTO LAWENSKI / WARTSKI DR,				
	RETURN JOURN	ΞY					
	RETURN TO GAN D2125 AND D916		D ROUTE IN REVERSE USING MAINLY R620, R102, P196, P200 AND P482 /				
12.16	KZPRERC274136	6 - 1.1 GAMALAKHE TO PORT SHEPSTONE					
	FORWARD JOUR	NEY					
	TRAFFIC CIRCLE TURN RIGHT INT L 1025, RETURN UP AND DROP O SKOGHEIM — TL DROP OFF NEXT TURN RIGHT INT WATTLE DR, TUF ALONG DEEP VA	, YIELD LEFT, PROCEED INTO AND ALONG D2125 OR AL O AND ALONG RAY NKONYENI ROAD, TURN RIGHT INTO AND TURN LEFT INTO AND ALONG 02125, WHICH BECO FF NEXT TO IZOTSHA PRIMARY — PROCEED WITH P20(IRN LEFT INTO AND ALONG N2 — PICK UP AND DROP O TO HLANGANANI PRIMARY — RETURN TO N2 AND TUR O AND ALONG PINE ST — PICK UP AND DROP OFF NEX N LEFT INTO AND ALONG PALM DR, N2, PROCEED TO 1 LE RD — PICK UP AND DROP OFF NEXT TO MARBURG S PICK UP AND DROP OFF EN ROUTE — PROCEED WITH O ICK UP AND DROP OFF EN ROUTE — PROCEED WITH	DNG RAY NKONYENI ROAD (0916 PROCEED WITH RAY NKONYENI ROAD, AT TERNATIVELY, FROM APPROVED TAXI RANK IN GAMALAKHE TOWNSHIP,) AND ALONG 11025 — PICK UP AND DROP OFF EN ROUTE — PROCEED WITH MES P482, PROCEED WITH P482, TURN LEFT INTO AND ALONG P200 — PICK) — PICK UP AND DROP OFF ALONG P200 EG IZOTSHA, EMNQAMULEZWENI, FF NEXT TO MERLEWOOD SECONDARY — PROCEED WITH N2 — PICK UP ANL N LEFT INTO AND ALONG PALM DR. TURN LEFT INTO AND ALONG WATTLE DR T TO MERLEWOOD SECONDARY MOUTE — TURN LEFT INTO AND ALONG WATTLE DR T TO MERLEWOOD PREIDMARY AND MERLEWOOD PRE-PRIMARY — RETURN TO MARBURG — PICK UP AND DROP OFF EN ROUTE — TURN LEFT INTO AND SECONDARY — RETURN AND TURN LEFT INTO AND ALONG N2, P196 (MAIN P196, TURN LEFT INTO AND ALONG SLIPWAY ST, TURN RIGHT INTO PORT				
	RETURN JOURN	RETURN JOURNEY					
	RD TURN RIGHT OFF NEXT TO HL ALONG PINE ST- ALONG WATTLE ALONG P200, TU LL 025 PICK UP A AND DROP OFF	INTO AND ALONG N2 — PICK UP AND DROP OFF NEXT ANGANANI PRIMARY — RETURN INTO AND ALONG N2, – PICK UP AND DROP OFF NEXT TO MERLEWOOD PRIM DR, PALM DR, N2, AT MARBURG TURN RIGHT INTO AND RN RIGHT INTO AND ALONG P482, PROCEED TO D2125 IND DROP OFF ALONG 1.41025 — RETURN AND TURN R	ND ALONG SLIPWAY ST, TURN RIGHT INTO AND ALONG P196 (MAIN HARDING TO MERLEWOOD SECONDARY — PROCEED WITH N2 — PICK UP AND DROP TURN LEFT INTO AND ALONG PALM DR, WATTLE OR, TURN RIGHT INTO AND ARY AND MERLEWOOD PRE — PRIMARY, RETURN AND TURN LEFT INTO AND ALONG P200 — PICK UP AND DROP OFF ALONG P200 — PROCEED INTO AND RAY NKONYENI ROAD, TURN RIGHT INTO AND ALONG LU 205, PROCEED WITT IGHT INTO AND ALONG D916, TURN LEFT INTO AND ALONG DL 089 — PICK UP .ONG D916, TURN RIGHT INTO AND ALONG ALONG DL 089, A2408, A2407				
12.17	KZPRERC274136	6/1 - 1.1 GAMALAKHE TO PORT SHEPSTONE					
	ALTERNATE ROU	JTE 1					
	CRESTON COLLE TURN RIGHT INT RETURN INTO AN AND ALONG DEN SHEPSTONE ST, LEFT INTO AND	EGE — PICK UP AND DROP OFF ALONG D440 — TURN L O AND ALONG RI 02, TURN LEFT INTO AND ALONG BAZI VD ALONG BAZLEY ST — TURN RIGHT INTO AND ALONG INIS SHEPSTONE ST — PICK UP AND DROP OFF NEXT T TURN LEFT INTO AND ALONG VOORTREKKER ST — PIC	1.1 ABOVE UP TO SKOGHEIM, TURN RIGHT INTO AND ALONG D440 TO EFT INTO AND ALONG MARINE DR PICK UP AND DROP OFF ALONG R620 — LEY ST – PICK UP AND DROP OFF NEXT TO PORT SHEPSTONE HOSPITAL — S CONNOR ST, TURN LEFT INTO AND ALONG REYNOLDT ST, TURN LEFT INTO O PORT SHEPSTONE JUNIOR / SENIOR PRIMARY — PROCEED WITH DENNIS CK UP AND DROP NEXT TO SUID — NATAL HIGH SCHOOL —RETURN AND TURN ALONG RYDER ST — PICK UP AND DROP OFF NEXT TO SHOPRITE AND TOTAL				
	RETURN JOURN	ΞY					
		IALAKHE TOWNSHIP GENERALLY ALONG THE FORWAR	D ROUTE IN REVERSE.				
12.18		6/2 - 1.1 GAMALAKHE TO PORT SHEPSTONE					
		ALTERNATE ROUTE 2					
	WHITE CITY — P EN ROUTE — RE HIND AND PORT	FROM APPROVED TAXI RANK IN GAMALAKHE, FOLLOW ROUTE AS PER 1.1 ABOVE UP TO MARBURG, PROCEED INTO AND ALONG P464, PROCEED TO WHITE CITY — PICK UP AND DROP OFF NEXT TO COVENANT CHURCH — PROCEED INTO AND ALONG STRELITZIARD ST — PICK UP AND DROP OFF EN ROUTE — RETURN TO WHITE CITY, CROSS P464 AND JOIN PELICAN ST, TURN RIGHT ONTO ALBERSVILLE RD — PICK UP AND DROP OFF NEXT JAI HIND AND PORT SHEPSTONE SECONDARY — PROCEED WITH ALBERSVILLE RD, TURN LEFT INTO AND ALONG MEMORIAL / REYNOLDT ST, TURN RIGHT INTO AND ALONG RYDER ST INTO PORT SHEPSTONE TAXI RANK					
	OR						
	ALTERNATIVELY						
	PICK UP AND DR		.1 ABOVE UP TO SKOGHEIM, TURN LEFT INTO AND ALONG D247, DL 014 — N RIGHT INTO AND ALONG N2 — PICK UP AND DROP OFF EN ROUTE — TURN F, TURN RIGHT INTO PORT SHEPSTONE TAXI RANK.				
	RETURN JOURN	ΞY					
	RETURN TO GAM	IALAKHE TOWNSHIP GENERALLY ALONG THE FORWAR	D ROUTE IN REVERSE.				

 12.19 KZPRERC2741366/3 - 1.1 GAMALAKHE TO PORT SHEPSTONE ALTERNATE ROUTE 3 FROM APPROVED TAXI RANK IN GAMALAKHE TOWNSHIP, FOLLOW ROUTE AS PER 1.1 ABOVE UP TO IZOTSHA, TURK RIGHT INTO AND ALONG P55, TURN RIGHT ONTO ROUND – ABOUT, TURN RIGHT INTO AND ALONG P55, — PICK UP AND DRO TO SOUTH COAST TOYOTA — RETURN CNTO ROUND — ABOUT, TURN RIGHT INTO AND ALONG RANCE RD, LUAR RD, ALESNID RP PICK UP AND DROP FE RE ROUT — TURN LIEFT INTO AND ALONG ENTERPROSE / LUAR RD, TURN RIGHT INTO AND ALONG RANCE RD, LUAR RD, ALESNID RD PICK UP AND NEXT TO RADIO SUMNY SOUTH, UGU MUNICIPALITY DISASTER MANAGEMENT CENTRE – PROCEED WITH N2, TURN LEFT INTO AND ALONG RD, JOIN MITCHELL DR, PROCEED INTO AND ALONG DENNIS SHEPSTONE ST, TURN LEFT INTO AND ALONG RYDER ST, PROCEED INTO AND ALONG RYDEN TAXI RANK OR ALTERNATIVELY FROM APPROVED TAXI RANK IN GAMALAKHE FOLLOW ROUTE AS PER 1.1 UP TO DD16, TURN RIGHT INTO AND ALONG G20, TURN RIGHT INTO AND ALONG SUPWAY ST, TURN RIGHT INTO AND ALONG P55, PROCEED WITH P55 AND TURN LEFT INTO AND ALONG G20, TURN RIGHT INTO NET CLUE UP AND DROP OFFER NOUTE — UTRN LIEFT INTO AND ALONG RAND RADUNG MARDING RD — PICK UP AND DROP OFF ALONG P196, TURN RIGHT INTO AND ALONG SUPWAY ST, TURN RIGHT INTO PORT SHEPSTONE TAXI RANK. RETURN JOURNEY FROM APPROVED TAXI RANK IN GAMALAKHE FOLLOW ROUTE AS PER 1.1 ABOVE UP TO IZOTSHA, TURN RIGHT INTO AND ALONG P50, TT INTO AND ALONG SOURD OFFER ROUTE — UTRN RIGHT INTO AND ALONG STOTT ST, TURN LEFT INTO AND ALONG ROUTE IN F INTO AND ALONG CONIN RO / STREMESTONE RETURN TO GAMALAKHE TOWNSHIP GENERALLY ALONG THE FORWARD ROUTE IN F INTO AND ALONG CONIN RO / STRELTZIA RD / JACRANDA RD, PROCEED INTO AND ALONG STOTT ST, TURN LIGHT INTO AND ALONG READ, TURN LIGHT INTO AND ALONG READ. TURN LIGHT INTO AND ALONG COMIRGED AND HARD RUDO P OFF ALEXT DO PARK RD O' DO R	E — TURN FEN ROUTE DROP OFF G QUARRY
FROM APPROVED TAXI RANK IN GAMALAKHE TOWNSHIP, FOLLOW ROUTE AS PER 1.1 ABOVE UP TO IZOTSHA, TURN RIGHT INTO AND ALONG P55, TURN RIGHT ONTO ROUND – ABOUT, TURN RIGHT INTO AND ALONG P56 — PICK UP AND DROP OFF EN ROUT LET INTO AND ALONG RED, TURN NOTO ROUND — ABOUT, TURN RIGHT INTO AND ALONG RED. PICK UP AND DROP OFF EN ROUT LET INTO AND ALONG RED, TURN ONTO ROUND — ABOUT, TURN RIGHT INTO AND ALONG RADCK – PICK UP AND DROP OFF EN ROUT LET INTO AND ALONG RED, TURN ONTO ROUND — ABOUT, TURN RIGHT INTO AND ALONG RANCE RO, LAL RO, ALESUND RD PICK UP AND NEXT TO RADIO SUMNY SOUTH, UGU MUNICIPALITY DISASTER MANAGEMENT CENTRE – PROCEED WITH AZ, TURN LEFT INTO AND ALONG RADE RO, LAL RO, ALESUND RD PICK UP AND NEXT TO RADIO SUMNY SOUTH, UGU MUNICIPALITY DISASTER MANAGEMENT CENTRE – PROCEED WITH AZ, TURN LEFT INTO AND ALONG ROUTE AND RADIO ROUTE AS PER 1.1 UP TO D916, TURN RIGHT INTO AND ALONG GU AND MACONG RADE RATIONADA ALONG RADE RATIONADA ALONG GAMANKKING RADIONADA ALONG RADIA MARDING RD – PICK UP AND DALONG GU. TURN RIGHT INTO AND ALONG PAND HEFT INTO AND ALONG RADIONADA ALONG RADIONA DALONG RADIONA DALONG RADIONA DALONG RADIONADA ALONG SAUNA MARDING RD – PICK UP AND DROP OFFF ALONG LETT INTO AND ALONG SAUNA TURN RIGHT INTO AND ALONG PS, PROCEED WITH P55 AND TURN LEFT INTO AND ALONG RADIONE TAXI RANK. RETURN JOURNEY FROM APPROVED TAXI RANK IN PORT SHEPSTONE RETURN TO GAMALAKHE TOWNSHIP GENERALLY ALONG THE FORWARD ROUTE IN F ALTERNATE ROUTE 4 12.20 KZPRERCZ741366/4 - 1.1 GAMALAKHE, FOLLOW ROUTE AS PER 1.1 ABOVE UP TO IZOTSHA, TURN RIGHT INTO AND ALONG P55, TI INTO AND ALONG RADIO TAXI RANK IN GAMALAKHE, FOLLOW ROUTE AS PER 1.1 ABOVE UP TO IZOTSHA, TURN RIGHT INTO AND ALONG P55, TI INTO AND ALONG RADION RED. TORN RIGHT ROT DA ALONG RED. TO SARE SUPPORTAL TO PART SHEPSTONE COUNTRY YCLUB – T INTO AND ALONG SEAWARD LAST, SINGH HARON RD, SREQ2, PICK UP AND DROD OFT ALONG SETT T ST, TURN LEFT INTO AN	E — TURN FEN ROUTE DROP OFF G QUARRY
TURN RIGHT INTO AND ALONG P55, TURN RIGHT ONTO ROUND – ABOUT, TURN LETF INTO SOUTH COAST TOYOTA – PICK UP AND DRCY TO SOUTH COAST TOYOTA – RETURN ONTO ROUND – ABOUT, TURN RIGHT INTO AND ALONG P55 – PICK UP AND DRCY OF - TURN LEFT INTO AND ALONG REQ; TURN LETT INTO AND ALONG VIDONI ST / HAAKON ST / SANDUME LM AND BACK – PICK UP AND DRCY OF - TURN LEFT INTO AND ALONG ENTERPROSE / LUA RD, TURN RIGHT INTO AND ALONG RANGE RO, LAA RD, ALESUND RO PICK UP AND DRCY OF - TURN LEFT INTO AND ALONG ENTERPROSE / LUA RD, TURN RIGHT INTO AND ALONG RANGE RO, LAA RD, ALESUND RO PICK UP AND DRCY OR RO, ION MITCHELL DR, PROCEED INTO AND ALONG DENNIS SHEPSTONE ST, TURN LEFT INTO AND ALONG RYDER ST, PROCEED INTO AND ALONG PROFORE NOT AND ALONG STOTA – PICK UP AND DROP OFF ALONG LU 25 – PICK UP AND DROP OFF ALONG LU 25 – PICK UP AND DROP OFF ALONG PROTE NCR ALTERNATIVELY FROM APPROVED TAXI RANK IN GAMALAKHE FOLLOW ROUTE AS PER 1.1 UP TO D916, TURN LEFT INTO AND ALONG PROTE ALONG P196, TU INTO AND ALONG SUPWAY ST, TURN RIGHT INTO AND ALONG MAIN HARDING RD – PICK UP AND DROP OFF ALONG P196, TU INTO AND ALONG SUPWAY ST, TURN RIGHT INTO AND ALONG RAME TAND AND RYDER ST, PROCEED INTO AND ALONG SUPWAY ST, TURN RIGHT INTO AND ALONG PARTY RETURN JOURNEY FROM APPROVED TAXI RANK IN GAMALAKHE, FOLLOW ROUTE AS PER 1.1 ABOVE UP TO IZOTSHA, TURN RIGHT INTO AND ALONG SPECIAL ST, TURN LEFT INTO AND ALONG SPECIAL ST, TURN LEFT INT	E — TURN FEN ROUTE DROP OFF G QUARRY
ALTERNATIVELY FROM APPROVED TAXI RANK IN GAMALAKHE FOLLOW ROUTE AS PER 1.1 UP TO D916, TURN RIGHT INTO AND ALONG LL 025 — PICK UP A OFF ALONG LL 025 — TURN RIGHT INTO AND ALONG P55, PROCEED WITH P55 AND TURN LEFT INTO AND ALONG P20, TURN RIGHT INTO N2 — PICK UP AND DROP OFFER ROUTE — TURN LEFT INTO AND ALONG MAIN HARDING RD — PICK UP AND DROP OFF ALONG P 196, TU INTO AND ALONG SLIPWAY ST, TURN RIGHT INTO PORT SHEPSTONE TAXI RANK. RETURN JOURNEY FROM APPROVED TAXI RANK IN PORT SHEPSTONE RETURN TO GAMALAKHE TOWNSHIP GENERALLY ALONG THE FORWARD ROUTE IN F ROM APPROVED TAXI RANK IN PORT SHEPSTONE RETURN TO GAMALAKHE TOWNSHIP GENERALLY ALONG THE FORWARD ROUTE IN F I2.20 KZPRERC2741366/4 - 1.1 GAMALAKHE, FOLLOW ROUTE AS PER 1.1 ABOVE UP TO IZOTSHA, TURN RIGHT INTO AND ALONG P55, TI NTO AND ALONG ROBIN R0 / STRELITZIR RD / JACARANDA RD, PROCEED INTO AND ALONG STOTT ST, TURN LEFT INTO AND ALONG RE3 ALTERNATE ROUTE 4 FROM APPROVED TAXI RANK IN GAMALAKHE, FOLLOW ROUTE AS PER 1.1 ABOVE UP TO IZOTSHA, TURN RIGHT INTO AND ALONG RE5, TI NTO AND ALONG ROBIN R0 / STRELITZIR RD / JACARANDA RD, PROCEED INTO AND ALONG STOTT ST, TURN LEFT INTO AND ALONG RE3 AND DROP OFF ALONG R620 - TURN LEFT INTO AND ALONG LENA RD / HARRISON DR, TURN LEFT INTO AND ALONG GENOTHRY CLUB — T INTO AND ALONG SEAWARD, ND OR MG&ZI AVENUE, PROCEED TO PARK RD OR TURN LEFT INTO AND ALONG GUNDRIN RD 7, TURN AND ALONG ABINGDON ST — PICK UP AND DROP OFF NEXT TO PORT SHEPSTONE COUNTRY CLUB — T INTO AND ALONG GAMWERCIAL RD, PROCEED AND TURN LEFT INTO AND ALONG METIMANA DR, PROCEED AND TUR NTO AND ALONG GOMMERCIAL RD, PROCEED AND TURN RIGHT INTO AND ALONG RETIMAN DR, RETIMAN DR, RIGHT INTO AND ALONG RIGZ — PROCE D WITH P464, TURN LEFT INTO AND ALONG RETIMAN DR, RIGHT INTO AND ALONG AND ALONG AUGUNE AS T— PICK UP AND DROP OFF ALONG ABINGDON ST — PICK UP AND DROP OFF ALONG RIGZ — PROCEED AND TURN LEFT INTO AND ALONG RIGA — PROCEED AND TURN LEFT INTO AND ALONG RIGA — PROCEED AND TURN LEFT INTO AND ALONG RIGHT INTO AND ALONG RIGZ — PROCE PICK UP AND DROP OFF ALONG PA	
FROM APPROVED TAXI RANK IN GAMALAKHE FOLLOW ROUTE AS PER 1.1 UP TO D916, TURN RIGHT INTO AND ALONG LU 025 — PICK UP AND DROP OFFEN ROUTE — TURN LEFT INTO AND ALONG P200, TURN RIGHT INTO ND AL ONG P200, TURN RIGHT INTO ND ALONG P200, TURN RIGHT INTO ND ALONG MAIN HARDING RD — PICK UP AND DROP OFF ALONG P 196, TU INTO AND ALONG SLIPWAY ST, TURN RIGHT INTO PORT SHEPSTONE TAXI RANK. RETURN JOURNEY FROM APPROVED TAXI RANK IN PORT SHEPSTONE RETURN TO GAMALAKHE TOWNSHIP GENERALLY ALONG THE FORWARD ROUTE IN F 12.20 KZPRERC2741366/4 - 1.1 GAMALAKHE TO PORT SHEPSTONE ALTERNATE ROUTE 4 FROM APPROVED TAXI RANK IN GAMALAKHE, FOLLOW ROUTE AS PER 1.1 ABOVE UP TO IZOTSHA, TURN RIGHT INTO AND ALONG P55, TI INTO AND ALONG ROBIN RD / STRELITZIA RD / JACRARNDA RD, PROCEED INTO AND ALONG STOTT ST, TURN LEFT INTO AND ALONG P56, TI INTO AND ALONG ROBIN RD / STRELITZIA RD / JACRARNDA RD, PROECED INTO AND ALONG STOTT ST, TURN LEFT INTO AND ALONG P57, TURN AND DROP OFF ALONG R820 - TURN LEFT INTO AND ALONG CHINA RD / JACRARNDA RD, PROCEED INTO AND ALONG STOTT ST, TURN LEFT INTO AND ALONG R57, TURN AND DROP OFF ALONG R820 - TURN LEFT INTO AND ALONG CONTRO T, TURN AND ALONG MIDON RD 7, TURN AND DROP OFF ALONG R820, TURN LEFT INTO AND ALONG CONTRO T, TURN AND TUN AND ALONG GAINGDON ST - PICK UP AND DROP OFF NEXT TO PORT SHEPSTONE COUNTRY CLUB — T INTO AND ALONG RABINGDON ST - PICK UP AND DROP OFF NEXT TO PORT SHEPSTONE COUNTRY CLUB — T INTO AND ALONG ABINGDON ST - PICK UP AND DROP OFF NEXT TO SPAR SUPERMARKET AND ALONG ABINGDON ST - RETURN AND TUN AND ALONG RUP AND DROP OFF ALONG AKHULWAN D. TO RUP AND AND OR MOP OFF NEXT TO SPAR SUPERMARKET AND ALONG ALONG MICHWOOD RD, TURN RIGHT INTO AND ALONG RUP AND DROP OFF ALONG AKHULWAN D. TO RUP AND TURN RIGHT INTO AND ALONG RUP AND DROP OFF ALONG AKHULWAND D. TOR NET PICK UP AND DROP OFF ALONG RAKEN ST — TURN RIGHT INT	
OFF ALONG LL 025 — TURN RIGHT INTO AND ALONG P55, PROCEED WITH P55 AND TURN LEFT INTO AND ALONG P200, TURN RIGHT INTO N2 — PICK UP AND DROP OFFEN ROUTE — TURN LEFT INTO AND ALONG MAIN HARDING RD — PICK UP AND DROP OFF ALONG P 196, TU INTO AND ALONG SLIPWAY ST, TURN RIGHT INTO PORT SHEPSTONE TAXI RANK. RETURN JOURNEY FROM APPROVED TAXI RANK IN PORT SHEPSTONE RETURN TO GAMALAKHE TOWNSHIP GENERALLY ALONG THE FORWARD ROUTE IN F 12.20 KZPRERC2741366/4 - 1.1 GAMALAKHE TO PORT SHEPSTONE ALTERNATE ROUTE 4 FROM APPROVED TAXI RANK IN GAMALAKHE, FOLLOW ROUTE AS PER 1.1 ABOVE UP TO IZOTSHA, TURN RIGHT INTO AND ALONG SPONDALONG BODIN RD / STRELITZIA RD / JACARANDA RD, PROCEED INTO AND ALONG STOTT ST, TURN LEFT INTO AND ALONG BODIN RD / STRELITZIA RD / JACARANDA RD, PROCEED INTO AND ALONG STOTT ST, TURN LEFT INTO AND ALONG BODIN RD / TURN AND DROP OFF ALONG RÖZ – TURN LEFT INTO AND ALONG LEMA RD / HARRISON DR, TURN LEFT INTO AND ALONG BODIN RD / TURN AND DROP OFF ALONG RÖZ – TURN LEFT INTO AND ALONG LEMA RD / HARRISON DR, TURN LEFT INTO AND ALONG BODIN RD / TURN AND ALONG SEMWENDIN 57, KING HARON RD 5, R620, R102 – PICK UP AND DROP OFF EXT TO PORT SHEPSTONE COUNTRY CLUB – T INTO AND ALONG ABINGDON ST – PICK UP AND DROP OFF NEXT TO PORT SHEPSTONE COUNTRY CLUB – T INTO AND ALONG COMMERCIAL RD, PROCEED AND TURN LEFT INTO AND ALONG MIGODN ST – RETURN AND TUR INTO AND ALONG COMMERCIAL RD, PROCEED AND TURN LEFT INTO AND ALONG MIGODN ST – PICK UP AND DROP OFF ALONG RIC2 – PICK UP AND DROP OFF ALONG RIC2 – PICK UP AND DROP OFF ALONG RUNG AURON RUNG ALONG	
FROM APPROVED TAXI RANK IN PORT SHEPSTONE RETURN TO GAMALAKHE TOWNSHIP GENERALLY ALONG THE FORWARD ROUTE IN F 12.20 KZPRERC2741366/4 - 1.1 GAMALAKHE TO PORT SHEPSTONE ALTERNATE ROUTE 4 FROM APPROVED TAXI RANK IN GAMALAKHE, FOLLOW ROUTE AS PER 1.1 ABOVE UP TO IZOTSHA, TURN RIGHT INTO AND ALONG PS5, TU INTO AND ALONG ROBIN RD / STRELITZIA RD / JACARANDA RD, PROCEED INTO AND ALONG STOTT ST, TURN LEFT INTO AND ALONG REZ AND DROP OFF ALONG R620 - TURN LEFT INTO AND ALONG LENA RD / HARRISON DR, TURN LEFT INTO AND ALONG GMDONI RD 7, TURN AND DALONG SEAWARD LN 57, KING HARON RD 5, R820, R102 —PICK UP AND DROP OFF NEXT TO PORT SHEPSTONE COUNTRY CLUB — T INTO AND ALONG GOLD DURBAN RD OR MGAZI AVENUE, PROCEED TO SPAR SUPERMARKET AND ALONG ABINGDON ST - RETURN AND TU INTO AND ALONG GOLD DURBAN RD OR MGAZI AVENUE, PROCEED TO PARK RD OR TURN LEFT INTO AND ALONG MICHWOOD RD, TURN NOT NU INTO AND ALONG COMMERCIAL RD, PROCEED AND TURN LEFT INTO AND ALONG RETHMAN DR. PROCEED AND TUP INTO AND ALONG COMMERCIAL RD, PROCEED AND TURN LEFT INTO AND ALONG RETHMAN DR. PROCEED AND TUP INTO AND ALONG COMMERCIAL RD, PROCEED AND TURN LEFT INTO AND ALONG RETHMAN DR. PROCEED AND TUP INTO AND ALONG COMMERCIAL RD, PROCEED AND TURN LEFT INTO AND ALONG RETHMAN DR. PROCEED AND TURN LEFT INTO AND ALONG RETHMAN DR. PROCEED AND TURN LEFT INTO AND ALONG ALBERSVILI PICK UP AND DROP OFF ALONG P464 — PROCEED WITH P464, TURN LEFT ONTO PELICAN ST, TURN RIGHT INTO AND ALONG ALBERSVILI PICK UP AND DROP OFF ALONG P464 — PROCEED WITH P464, TURN LEFT INTO PRELICAN ST, TURN RIGHT INTO AND ALONG ALBERSVILI PICK	AND ALONG
 12.20 KZPRERC2741366/4 - 1.1 GAMALAKHE TO PORT SHEPSTONE ALTERNATE ROUTE 4 FROM APPROVED TAXI RANK IN GAMALAKHE, FOLLOW ROUTE AS PER 1.1 ABOVE UP TO IZOTSHA, TURN RIGHT INTO AND ALONG P55, TU INTO AND ALONG ROBIN RD / STRELITZIA RD / JACARANDA RD, PROCEED INTO AND ALONG STOTT ST, TURN LEFT INTO AND ALONG R02 AND DROP OFF ALONG R020 - TURN LEFT INTO AND ALONG LENA RD / HARRISON DR, TURN LEFT INTO AND ALONG UMDONI RD 7, TURN AND DROP OFF ALONG R020 - TURN LEFT INTO AND ALONG LENA RD / HARRISON DR, TURN LEFT INTO AND ALONG UMDONI RD 7, TURN AND ALONG ABINGDON ST - PICK UP AND DROP OFF NEXT TO SPAR SUPERMARKET AND ALONG ABINGDON ST - RETURN AND TU INTO AND ALONG ABINGDON ST - PICK UP AND DROP OFF NEXT TO SPAR SUPERMARKET AND ALONG ABINGDON ST - RETURN AND TU INTO AND ALONG OLD DURBAN RD OR MGAZI AVENUE, PROCEED TO PARK RD OR TURN LEFT INTO AND ALONG MICHWOOD RD, TURN RIGHT INTO AND ALONG RETHMAN DR, R102 OR FROM RETHMAN DR, PROCEED AND TUR AND ALONG MKHUHLIWA RD / MDONI RD, TURN RIGHT INTO AND ALONG RETHMAN DR, R102 CP FROM CETHMAN DR, PROCEED AND TUR AND ALONG OMMERCIAL RD, PROCEED WITH VP64, TURN LEFT INTO AND ALONG ALENSYLL PICK UP AND DROP OFF ALONG P464 - PROCEED WITH VP64, TURN LEFT INTO AND ALONG ALENSYLL PICK UP AND DROP OFF ALONG P464 - PROCEED WITH VP64, TURN LEFT INTO AND ALONG ALENSYLL PICK UP AND DROP OFF EN ROUTE TURN LEFT INTO AND ALONG MEMORIAL / REYNOLDT ST, TURN RIGHT INTO AND ALONG NELSON MA RYDER ST INTO PORT SHEPSTONE TAXI RANK. RETURN JOURNEY FROM PORT SHEPSTONE TAXI RANK RETURN TO GAMALAKHE TOWNSHIP GENERALLY ALONG THE FORWARD ROUTE IN REVERSE.	
ALTERNATE ROUTE 4 FROM APPROVED TAXI RANK IN GAMALAKHE, FOLLOW ROUTE AS PER 1.1 ABOVE UP TO IZOTSHA, TURN RIGHT INTO AND ALONG P55, TT INTO AND ALONG ROBIN RD / STRELITZIA RD / JACARANDA RD, PROCEED INTO AND ALONG STOTT ST, TURN LEFT INTO AND ALONG R62 AND DROP OFF ALONG R620 - TURN LEFT INTO AND ALONG LENA RD / HARRISON DR, TURN LEFT INTO AND ALONG UMDONI RD 7, TURN AND ALONG SEAWARD LN 57, KING HARON RD 5, R620, R102 — PICK UP AND DROP OFF NEXT TO PORT SHEPSTONE COUNTRY CLUB — T INTO AND ALONG ABINGDON ST — PICK UP AND DROP OFF NEXT TO SPAR SUPERMARKET AND ALONG ABINGDON ST - RETURN AND TU INTO AND ALONG ADUNG ADIN RD, TURN RIGHT INTO AND DALONG RETHMAN DR, R102 OR FROM RETHMAN DR, PROCEED AND TUR AND ALONG MKHUHLUWA RD / MDONI RD, TURN RIGHT INTO AND ALONG RETHMAN DR, R102 OR FROM RETHMAN DR, PROCEED AND TUR AND ALONG MKHUHLUWA RD / MDONI RD, TURN RIGHT INTO AND ALONG RETHMAN DR, R102 OR FROM RETHMAN DR, PROCEED AND TUR AND ALONG MKHUHLUWA RD / MDONI RD, TURN RIGHT INTO AND ALONG RETHMAN DR, R102 OR FROM RETHMAN DR, PROCEED AND TUR AND ALONG DROP OFF ALONG P464 — PROCEED WITH P464, TURN LEFT INTO AND ALONG ALERSVILI PICK UP AND DROP OFF EN ROUTE TURN LEFT INTO AND ALONG MEMORIAL / REYNOLDT ST, TURN RIGHT INTO AND ALONG SHOOTERS' PICK UP AND DROP OFF EN ROUTE TURN LEFT INTO AND ALONG MEMORIAL / REYNOLDT ST, TURN RIGHT INTO AND ALONG NELSON MA RYDER ST INTO PORT SHEPSTONE TAXI RANK. RETURN JOURNEY FROM PORT SHEPSTONE TAXI RANK RETURN TO GAMALAKHE TOWNSHIP GENERALLY ALONG THE FORWARD ROUTE IN REVERSE. 12.21 KZPRERC2741366/5 - 1.1 GAMALAKHE TO PORT SHEPSTONE ALTERNATE ROUTE 5 FROM APPROVED TAXI RANK IN GAMALAKHE TOWNSHIP, FOLLOW ROUTE AS PER 1.1 ABOVE UP TO IZOTSHA, TURN RIGHT INTO AND ALONG RE1. PROCEED WITH P55, TURN LEFT INTO AND ALONG R61, EXIT FREEWAY AT MARBURG, TURN LEFT INTO AND ALONG N2, TURN LEFT INTO P196, TURN LEFT INTO AND ALONG R61, EXIT FREEWAY AT MARBURG, TURN LEFT INTO AND ALONG N2, TURN LEFT INTO P196, TURN LEFT INTO AND ALONG REA REA RPIMARY — PICCEED INTO AND ALONG DAIRY ST, TURN RIGHT INTO A	EVERSE.
FROM APPROVED TAXI RANK IN GAMALAKHE, FOLLOW ROUTE AS PER 1.1 ABOVE UP TO IZOTSHA, TURN RIGHT INTO AND ALONG P55, TU INTO AND ALONG ROBIN RD / STRELITZIA RD / JACARANDA RD, PROCEED INTO AND ALONG STOTT ST, TURN LEFT INTO AND ALONG R82 AND DROP OFF ALONG R820 - TURN LEFT INTO AND ALONG LENAR AD / HARRISON DR, TURN LEFT INTO AND ALONG UMDONI RD 7, TURN AND ALONG SEAWARD LN 57, KING HARON RD 5, R620, R120_PICK UP AND DROP OFF NEXT TO PORT SHEPSTONE COUNTRY CLUB — T INTO AND ALONG ABINGDON ST — PICK UP AND DROP OFF NEXT TO SPAR SUPERMARKET AND ALONG ABINGDON ST - RETURN AND TU INTO AND ALONG OLD DURBAN RD OR MGAZI AVENUE, PROCEED TO PARK RD OR TURN LEFT INTO AND ALONG MICHWOOD RD, TURN A DALONG MKHUHLWA RD / MDONI RD, TURN RIGHT INTO AND ALONG RETHMAN DR, R102 OR FROM RETHMAN DR, PROCEED AND TUR INTO AND ALONG COMMERCIAL RD, PROCEED AND TURN LEFT INTO AND ALONG R102 — PICK UP AND DROP OFF ALONG R102 — PROCC R102, TURN RIGHT INTO AND ALONG AIKEN ST — PICK UP AND DROP OFF ALONG AIKEN ST — TURN RIGHT INTO AND ALONG SHOOTERS' PICK UP AND DROP OFF ALONG P464 — PROCEED WITH P464, TURN LEFT INTO AND ALONG AIKEN ST — TURN RIGHT INTO AND ALONG SHOOTERS' PICK UP AND DROP OFF EN ROUTE TURN LEFT INTO AND ALONG MEMORIAL / REYNOLDT ST, TURN RIGHT INTO AND ALONG NELSON MA RYDER ST INTO PORT SHEPSTONE TAXI RANK. RETURN JOURNEY FROM PORT SHEPSTONE TAXI RANK RETURN TO GAMALAKHE TOWNSHIP GENERALLY ALONG THE FORWARD ROUTE IN REVERSE. 12.21 KZPRERC2741366/5 - 1.1 GAMALAKHE TO PORT SHEPSTONE ALTERNATE ROUTE 5 FROM APPROVED TAXI RANK IN GAMALAKHE TOWNSHIP, FOLLOW ROUTE AS PER 1.1 ABOVE UP TO IZOTSHA, TURN RIGHT INTO AND ALONG R2, TURN LEFT INTO AND ALONG R2, TURN LEFT INTO P196, TURN LEFT INTO AND ALONG R61, EXIT FREEWAY AT MARBURG, TURN LEFT INTO AND ALONG N2, TURN LEFT INTO P196, TURN LEFT INTO AND ALONG RC1464, PROCEED INTO AND ALONG DAIRY ST, TURN RIGHT INTO AND ALONG R2, TURN LEFT INTO P196, TURN LEFT INTO AND ALONG RC1464, PROCEED INTO AND ALONG DAIRY ST, TURN RIGHT INTO AND ALONG R2, TURN LEFT INTO P196, TURN LEFT INTO AND ALONG	
INTO AND ALONG ROBIN RD / STRELITZIA RD / JACARANDA RD, PROCEED INTO AND ALONG STOTT ST, TURN LEFT INTO AND ALONG RÖZ AND DROP OFF ALONG RĞ20 - TURN LEFT INTO AND ALONG LENA RD / HARRISON DR, TURN LEFT INTO AND ALONG UMDONI RD 7, TURN AND ALONG SEAWARD LN 57, KING HARON RD 5, R620, R102 —PICK UP AND DROP OFF NEXT TO PORT SHEPSTONE COUNTRY CLUB — T INTO AND ALONG SEAWARD LN 57, KING HARON RD 5, R620, R102 —PICK UP AND DROP OFF NEXT TO PORT SHEPSTONE COUNTRY CLUB — INTO AND ALONG GUD UNBAN RD OR MGAZI AVENUE, PROCEED TO PARK RD OR TURN LEFT INTO AND ALONG MBICHWOOD RD, TURN R AND ALONG MKHUHLWA RD / MDONI RD, TURN RIGHT INTO AND ALONG RETHMAN DR, R102 OR FROM RETHMAN DR. PROCEED AND TUF INTO AND ALONG COMMERCIAL RD, PROCEED AND TURN LEFT INTO AND ALONG R102 — PICK UP AND DROP OFF ALONG R102 — PROCE R102, TURN RIGHT INTO AND ALONG AIKEN ST — PICK UP AND DROP OFF ALONG R102 — PROCE R102, TURN RIGHT INTO AND ALONG AIKEN ST — PICK UP AND DROP OFF ALONG R102 — PROCE R102, TURN RIGHT INTO AND ALONG AIKEN ST — PICK UP AND DROP OFF ALONG R102 — PROCE R102, TURN RIGHT INTO AND ALONG AIKEN ST — PICK UP AND DROP OFF ALONG R102 — PROCE R102, TURN RIGHT INTO AND ALONG AIKEN ST — PICK UP AND DROP OFF ALONG R102 — PROCE R102, TURN RIGHT INTO AND ALONG ALONG AND ALONG MEMORIAL / REYNOLDT ST, TURN RIGHT INTO AND ALONG ALBERSVILI PICK UP AND DROP OFF EN ROUTE TURN LEFT INTO AND ALONG MEMORIAL / REYNOLDT ST, TURN RIGHT INTO AND ALONG NELSON MA RYDER ST INTO PORT SHEPSTONE TAXI RANK. RETURN JOURNEY FROM PORT SHEPSTONE TAXI RANK RETURN TO GAMALAKHE TOWNSHIP GENERALLY ALONG THE FORWARD ROUTE IN REVERSE. 12.21 KZPRERC2741366/5 - 1.1 GAMALAKHE TO PORT SHEPSTONE ALTERNATE ROUTE 5 FROM APPROVED TAXI RANK IN GAMALAKHE TOWNSHIP, FOLLOW ROUTE AS PER 1.1 ABOVE UP TO IZOTSHA, TURN RIGHT INTO AND ALONG PROTEA ST, CROSS P464, PROCEED INTO AND ALONG DAIRY ST, TURN RIGHT INTO AND ALONG R0.1, EFT INTO P196, TURN LEFT INTO AND ALONG R0.1, EXIT FREEWAY AT MARBURG, TURN LEFT INTO AND ALONG N2, TURN LEFT INTO P196, TURN LEFT INTO AND ALONG PROTEA ST, C	
FROM PORT SHEPSTONE TAXI RANK RETURN TO GAMALAKHE TOWNSHIP GENERALLY ALONG THE FORWARD ROUTE IN REVERSE. 12.21 KZPRERC2741366/5 - 1.1 GAMALAKHE TO PORT SHEPSTONE ALTERNATE ROUTE 5 ALTERNATE ROUTE 5 FROM APPROVED TAXI RANK IN GAMALAKHE TOWNSHIP, FOLLOW ROUTE AS PER 1.1 ABOVE UP TO IZOTSHA, TURN RIGHT INTO AND AL PROCEED WITH P55, TURN LEFT INTO AND ALONG R61, EXIT FREEWAY AT MARBURG, TURN LEFT INTO AND ALONG N2, TURN LEFT INTO AND ALONG FRIE TURN LEFT INTO AND ALONG PROTEA ST, CROSS P464, PROCEED INTO AND ALONG DAIRY ST, TURN RIGHT INTO AND ALONG FRIE TURN LEFT INTO AND ALONG CEAN VIEW TO RA ENGAR PRIMARY — PICK UP AND DROP OFF EN ROUTE — RETURN AND TURN LEFT INTO) — PICK UP RIGHT INTO JRN LEFT RN RIGHT IGHT INTO N RIGHT EED WITH HILL — E RD —
12.21 KZPRERC2741366/5 - 1.1 GAMALAKHE TO PORT SHEPSTONE ALTERNATE ROUTE 5 ALTERNATE ROUTE 5 FROM APPROVED TAXI RANK IN GAMALAKHE TOWNSHIP, FOLLOW ROUTE AS PER 1.1 ABOVE UP TO IZOTSHA, TURN RIGHT INTO AND AL PROCEED WITH P55, TURN LEFT INTO AND ALONG R61, EXIT FREEWAY AT MARBURG, TURN LEFT INTO AND ALONG N2, TURN LEFT INTO P196, TURN LEFT INTO AND ALONG PROTEA ST, CROSS P464, PROCEED NITO AND ALONG DAIRY ST, TURN RIGHT INTO AND ALONG FRIE TURN LEFT INTO AND ALONG OCEAN VIEW TO RA ENGAR PRIMARY — PICK UP AND DROP OFF EN ROUTE — RETURN AND TURN LEFT INTO	
ALTERNATE ROUTE 5 FROM APPROVED TAXI RANK IN GAMALAKHE TOWNSHIP, FOLLOW ROUTE AS PER 1.1 ABOVE UP TO IZOTSHA, TURN RIGHT INTO AND AL PROCEED WITH P55, TURN LEFT INTO AND ALONG R61, EXIT FREEWAY AT MARBURG, TURN LEFT INTO AND ALONG N2, TURN LEFT INTO P196, TURN LEFT INTO AND ALONG PROTEA ST, CROSS P464, PROCEED INTO AND ALONG DAIRY ST, TURN RIGHT INTO AND ALONG FRIE TURN LEFT INTO AND ALONG OCEAN VIEW TO RA ENGAR PRIMARY — PICK UP AND DROP OFF EN ROUTE — RETURN AND TURN LEFT IN	
FROM APPROVED TAXI RANK IN GAMALAKHE TOWNSHIP, FOLLOW ROUTE AS PER 1.1 ABOVE UP TO IZOTSHA, TURN RIGHT INTO AND AL PROCEED WITH P55, TURN LEFT INTO AND ALONG R61, EXIT FREEWAY AT MARBURG, TURN LEFT INTO AND ALONG N2, TURN LEFT INTO P196, TURN LEFT INTO AND ALONG PROTEA ST, CROSS P464, PROCEED INTO AND ALONG DAIRY ST, TURN RIGHT INTO AND ALONG FRIE TURN LEFT INTO AND ALONG OCEAN VIEW TO RA ENGAR PRIMARY — PICK UP AND DROP OFF EN ROUTE — RETURN AND TURN LEFT IN	
PROCEED WITH P55, TURN LEFT INTO AND ALONG R61, EXIT FREEWAY AT MARBURG, TURN LEFT INTO AND ALONG N2, TURN LEFT INTO P196, TURN LEFT INTO AND ALONG PROTEA ST, CROSS P464, PROCEED INTO AND ALONG DAIRY ST, TURN RIGHT INTO AND ALONG FRE TURN LEFT INTO AND ALONG OCEAN VIEW TO RA ENGAR PRIMARY — PICK UP AND DROP OFF EN ROUTE — RETURN AND TURN LEFT IN	
ALONG CRESCENT ST, CROSS P464, TURN LEFT INTO AND ALONG DEEP VALE RD / ANDREASON ST — PICK UP AND DROP OFF ALONG A ST — TURN RIGHT INTO AND ALONG MEMORIAL ST / REYNOLDT ST / P196 / MANDELA EXTENSION AND RYDER ST INTO PORT SHEPSTON	AND ALONG SLAND DR, TO AND NDREASON
RETURN JOURNEY	
RETURN TO GAMALAKHE TOWNSHIP GENERALLY ALONG THE FORWARD ROUTE IN REVERSE.	
12.22 KZPRERC2742493 - 1.4 GAMALAKHE TO MARGATE	
ALTERNATE ROUTE 1	
FORWARD JOURNEY	
FROM APPROVED TAXI RANK IN GAMALAKHE, FOLLOW ROUTE AS PER 1.4 ABOVE UP TO D916, TURN LEFT INTO AND ALONG D1089, RETI TURN LEFT INTO AND ALONG D916 — PICK UP AND DROP OFF AT GUGULETHU, SANGWENI, OKHALWENI, ENSANGWINI,EMQOLOMBENI, A KWAMADLALA — TURN RIGHT INTO AND ALONG A2407, A2408, A2409, A2410 AND A2413, RETURN AND PROCEED INTO AND ALONG D916, INTO AND ALONG L1025 — PICK UP AND DROP OFF EN ROUTE PROCEED AND TURN RIGHT INTO AND ALONG P55, R620 PICK UP AND DROP ALONG R620, TURN LEFT INTO AND ALONG MARINE DR — TURN RIGHT INTO AND ALONG UPLANDS / ERASMUS ST — PICK UP AND DROP TO PAVILLION AND MARGATE POLICE STATION — TURN LEFT INTO AND ALONG R620, TURN LEFT INTO EMOYENI TAXI RANK OR ALTERN, FROM APPROVED TAXI RANK IN GAMALAKHE, FOLLOW ROUTE AS PER 1.4 ABOVE UP TO P55 (SOUTH COAST MALL), TURN RIGHT INTO A BUCKINGHAM RD, TURN LEFT INTO AND ALONG MITCHELL / GREY / QUEEN ST, TURN RIGHT INTO AND ALONG BUGLE RD, TURN LEFT INTO LONG BEACH ST, TURN RIGHT INTO AND ALONG R620 — PICK UP AND DROP OFF ALONG R620 PROCEED WITH R620, TURN LEFT INTO EM RANK.	ND
RETURN JOURNEY	TURN LEFT OP OFF OFF NEXT TIVELY ND ALONG O AND A
RETURN TO GAMALAKHE GENERALLY ALONG THE FORWARD ROUTE IN REVERSE.	TURN LEFT OP OFF OFF NEXT TIVELY ND ALONG O AND A

		transport Department: Transport Province of KwaZulu-Natal		GAZETTE LGKZNG46-2023-FEB REGION: ALL
12.23	KZPRERC27424	93/2 - 1.4 GAMALAKHE TO MARGATE		
	ALTERNATE RO	UTE 3		
	FORWARD JOUI	RNEY		
	LEFT INTO AND PICK UP AND DI AND ALONG BO LEFT INTO AND SEASLOPE, MA'A AND ALONG HA ALONG STEYNS RIGHT INTO AND ALON TURN LEFT INTO 29, RIDGE RD 9,	ALONG WINGATE AVE, TURN RIGHT INTO A ROP OFF EN ROUTE — TURN LEFT INTO AN NZAIER ST 20, TURN RIGHT INTO AND ALON ALONG LOUIS BOTHA 8 TO LEONARD RD 53 RGATE SPORT'S SCHOOL - TURN LEFT INT RCOURT ST, TURN LEFT INTO AND ALONG 6 RD, PROCEED TO MOURANTE RD, TURN R D ALONG WARTSKI / LAWENSKI DR 63, TURI IG TURNBULL RD — PICK UP AND DROP OF O AND ALONG MARINE DR OR ALTERNATIVI	IND ALONG ALEXANDER AVE, TURN RIGHT IN D ALONG PETER RD, TURN RIGHT INTO AND 05 FREDERICK RD 79, 49, 26, TURN LEFT INT 3, TURN LEFT INTO AND ALONG SHEPSTONE 0 AND ALONG LAWENSKI DR, TURN RIGHT IN KRUGER RD, TURN LEFT INTO AND ALONG B IGHT INTO AND ALONG HARCOURT ST. TURI N RIGHT INTO AND ALONG WINDSOR AVE 1 F EN ROUTE — CROSS R620 AND JOIN NATI ELY TURN LEFT INTO AND ALONG HOMESTE L RD 60, TURN LEFT INTO AND ALONG ERAS	NTO AND ALONG O'RELLY RD, TURN LEFT INTO ROWN'S RD, AND BACK TURN RIGHT INTO AND N RIGHT INTO AND ALONG O'REILLY RD, TURN TO ELGIN PL. CARILSE CRESC, TURN RIGHT
	RETURN ROUTE	5		
		MALAKHE GENERALLY ALONG THE FORWA	RD ROUTE IN REVERSE.	
12.24	KZPRERC27424	93/3 - 1.4 GAMALAKHE TO MARGATE		
	ALTERNATE RO	UTE 4		
	FORWARD JOUI	RNEY		
	INTO AND ALON PROCEED WITH LOCK, TURN LE ONTO QUARRY R620 — PICK UF UPLANDS / ERA PICK UP AND DF RETURN JOURN	IG P520, TURN RIGHT INTO AND ALONG D33 I MZOBE RD, TURN LEFT INTO AND ALONG I FT ONTO LINKS RD / TEDDER AVE, PROCEE RD — PICK UP AND DROP OFF AT EXTENSI 2 AND DROP OFF ALONG R620 - TURN LEFT SMUS RD — PICK UP AND DROP OFF NEXT ROP OFF NEXT TO PICK N PAY — TURN LEF JEY	17, PROCEED TO MZOBE RD — PICK UP AND D337 / P520, TURN RIGHT INTO AND ALONG F D AND TURN LEFT ONTO ALEXANDER AVE, ON 8 — RETURN AND TURN LEFT INTO AND INTO AND ALONG MARINE DR— PICK UP AN TO PAVILLION AND MARGATE POLICE STATI T INTO EMOYENI TAXI RANK.	P200, TURN LEFT INTO AND ALONG BOBBY TURN RIGHT ONTO WINGATE AVE, TURN LEFT ALONG SEASLOPE RD, TURN RIGHT ONTO ID DROP OFF EN ROUTE — TURN RIGHT ONTO ION — TURN LEFT INTO AND ALONG R620 —
12.25		T 3 & 7, KWANOSITHA AND GAMALAKHE GE 93/4 - 1.4 GAMALAKHE TO MARGATE	NERALLY ALONG THE FORWARD ROUTE IN F	REVERSE.
12.25	ALTERNATE RO			
	FORWARD JOUI			
	FROM GAMALAH LUSTRE PLATIN PIONEER RD, TU CRANE RD, TUR SETTLERS RD, I TO CHIDDINGS1	KHE TAXI RANK, FOLLOW ROUTE AS PER 1. IG, EZINSIMBINI, AND CHRISTIAN COLLEGE URN LEFT INTO AND ALONG JULIA RD, TURI RN LEFT INTO AND ALONG CAPTAIN DAVIES RETURN TO CAPTAIN DAVIES RD, TURN RIC TONE RD, RETURN TO PIONEER RD, TURN L D ALONG P200, TURN LEFT INTO AND ALON	TURN LEFT INTO AND ALONG PIONEER RD / N RIGHT INTO AND ALONG CHARLES ADAMS RD, TURN RIGHT INTO AND ALONG HALSTE	RD, TURN LEFT INTO AND ALONG JOHN RD RD, TURN LEFT INTO AND ALONG K UP AND DROP OFF EN ROUTE — PROCEED ROP OFF EN ROUTE- PROCEED AND TURN
	RETURN TO GA	MALAKHE GENERALLY ALONG THE FORWA	RD ROUTE IN REVERSE.	
12.26	KZPRERC27425	91 - 1.2 GAMALAKHE TO PORT SHEPSTONE		
	FORWARD JOUI	RNEY		
	ROUTE PROCELE AND ALONG QU AND DROP OFF FREEWAY AT M TURN RIGHT IN' ALONG WINGAT AND DROP OFF MIDDLE SCHOO WARTSKI DR — OFF NEXT TO S — PROCEED WI AND DROP OFF	ED TO MZOBE RD, TURN LEFT INTO AND AL IARRY RD (EXTENSION 8) — PICK UP AND E EN ROUTE — RETURN AND PROCEED WITT ARBURG, TURN LEFT INTO AND ALONG N2, TO PORT SHEPSTONE TAXI RANK OR ALTEI TE AVENUE, TURN LEFT INTO AND ALONG A EN ROUTE — TURN LEFT INTO AND ALONG O L — TURN LEFT INTO AND ALONG LOUIS B PICK UP AND DROP OFF NEXT TO SEASIOF IARGATE POLICE STATION AND PAVILLION A RIGHT INTO AND ALONG R620 OUTH COAST TOYOTA — RETURN AND TUP ITH P55, TURN LEFT INTO AND ALONG R620 NEXT TO PICK N PAY — TURN LEFT INTO AND ALONG R620	ONG D337, P520, P200, TURN RIGHT INTO AN DROP OFF EN ROUTE — RETURN AND TURN 4 QUARRY RD, TURN LEFT INTO AND ALONG P196 — PICK UP AND DROP OFF ALONG P13 RNATIVELY FOLLOW ROUTE AS PER 1.2 ABO LEXANDER AVENUE, TURN RIGHT INTO AND B ROOSEVELDT ST / CHRISTOPHER ST / LION DTHA AVENUE, TURN RIGHT INTO AND ALONG PE, MARGATE HOSPITAL, CHECKERS — PRO - TURN LEFT INTO AND ALONG UPLANDS RE AND DROP OFF ALONG R620 — TURN LEFT I IN RIGHT INTO AND ALONG P55 — PICK UP AND DROP GAND DROP OFF ALONG R620 — " M ALONG AIKEN ST — PICK UP AND DROP	IG WARTSKI / LAWENSKI DR, PROCEED WITH CEED TO ERASMUS ST — PICK UP AND DROP 0, MARINE DR— PICK UP AND DROP OFF EN INTO AND ALONG P55 — PICK UP AND DROP AND DROP OFF NEXT TO SOUTH COAST MALL TURN RIGHT INTO AND ALONG R102 — PICK UP





transport

Department: Transport Province of KwaZulu-Natal

GAZETTE LGKZNG46-2023-FEB

REGION: ALL

KZPRERC2742934 - 1.8 GAMALAKHE TO MARGATE BY WAY OF PORT SHEPSTONE 12.31

FORWARD JOURNEY

FORWARD JOURNEY FROM APPROVED TAXI RANK IN GAMALAKHE TOWNSHIP, TURN LEFT ONTO D916, TURN LEFT ONTO D2125 WHICH BECOMES P482, TURN LEFT ONTO P200 — PICK UP & DROP OFF AT IZOTSHA, EMNQAMULEZWENI (OR ALTERNATIVELY TURN RIGHT ONTO D2125 WHICH BECOMES P482, TURN LEFT ONTO P196 (MAIN HARDING RD, NELSON M&ELA DR - PICK UP & DROP OFF OPPOSITE BATES, MARBURG - PICK UP & DROP OFF AT MARBURG - TURN LEFT ONTO P196 (MAIN HARDING RD, NELSON M&ELA DR - PICK UP & DROP OFF OPPOSITE BATES, MARBURG CLINIC, BP GARAGE, TAJ HOTEL - TURN RIGHT ONTO RYDER STREET, TURN RIGHT ONTO DENNIS SHEPSTONE/ MITCHELL DR, TURN LEFT ONTO ARTHUR ST/ CONNOR ST, TURN RIGHT ONTO BAZLEY ST - PICK UP & DROP OFF OPPOSITE GAWINI WATER SUPPLY, HIBISCUS & PORT SHEPSTONE HOSPITAL, TURN LEFT ONTO COLEY ST -PICK UP & DROP OFF OPPOSITE BATTERY CENTRE - RETURN TO BAZLEY ST, TURN RIGHT ONTO R102, TURN LEFT ONTO R620 - PICK UP & DROP OFF OPPOSITE ZEBRA, UGU REGIONAL OFFICE, NASH SERVICE STATION, MAC DONALD FARM, DAWN VIEW, BEACH TERMINUS, MYOLA, DR INN - TURN RIGHT ONTO P55, TURN LEFT ONTO ROUND - ABOUT, PROCEED TO SOUTH COAST TOYOTA, BMW, HINO, PG GLASS, SIGNL&, MIDAS, GENERAL MOTORS ETC - PICK UP & DROP OFF OPPOSITE SOUTH COAST TOYOTA - NETURN TO ROUND - ABOUT, TURN RIGHT ONTO P55 - TURN LEFT ONTO SOUTH COAST MALL PICK UP & DROP OFF ZONE - PICK UP & DROP OFF - RETURN & TURN & TURN RIGHT ONTO P55, TURN RIGHT ONTO MARINE DR - PICK UP & DROP OFF AT SHELLY BEACH, OPPOSITE ESKOM, SURF BAY, ST MICHAEL'S ON SEA, SPAR SUPERMARKET, UVONGO BIRD PARK, MANABA, ENKONGWENI, -TURN LEFT ONTO MARINE DR PICK UP & DROP OFF I RETURN & TURN RIGHT ONTO DILLICOCY TEDDER ST. PROCEED STRAIGHT TO ALEX&ER RD, TURN RIGHT ONTO WINGATE AVE/ SEASLOPE RD, TURN LEFT ONTO SUBMARKET, UVONGO BIRD PARK, MANABA, ENKONGWENI, -TURN LEFT ONTO MARINE DR PICK UP & BOOP OFF I MARGATE TOWN TURN RIGHT ONTO DLELLCOCY TEDDER ST. PROCEED STRAIGHT TO ALEX&ER RD, TURN RIGHT ONTO WINGATE AVE/ SEASLOPE RD, TURN LEFT ONTO SUBMATE AVE ONTO BAUHANIA AVE TONTO EXTENSION &/ QUARRY RD - PICK UP & DROP OF

12.32 KZPRERC2743032 - 1.6 GAMALAKHE TO PORT SHEPSTONE

FORWARD JOURNEY

FROM APPROVED TAXI RANK IN GAMALAKHE, MARGATE GAMALAKHE TAXIS PROCEED TO MARGATE USING ANY APPROVED ROUTE TO MARGATE & FROM MARGATE, MARGATE - GAMALAKHE TAXI ASSOCIATION'S TAXIS, PICK UP PASSENGERS FROM MARGATE TOWN USING MARINE DR, TURN RIGHT ONTO UPL&S / ERASMUS RD - PICK UP COMMUTERS OPPOSITE PRICE & PRIDE, SHOPRITE, MARGATE POLICE STATION, PROCEED TO RIGHT ONTO UPL&S / ERASMUS RD - PICK UP COMMUTERS OPPOSITE PRICE & PRICE, SHOPRITE, MARGATE POLICE STATION, PROCEED TO WARTSKI DRIVE - PICK UP & DROP OFF NEXT TO PICK N PAY, - TURN LEFT INTO ADDOS VELDT ST, TURN RIGHT INTO & ALONG TEDDER/ JELLICOE AVE, TURN LEFT INTO & ALONG ALEX&ER AVE - PICK UP & DROP OFF EN ROUTE - TURN RIGHT INTO & ALONG SESLOPES / WINGATE AVE, TURN LEFT INTO & ALONG QUARRY RD, PROCEED TO EXT & PICKUP & DROP OFF EN ROUTE - TURN RIGHT INTO & ALONG SESLOPES / WINGATE AVE, TURN LEFT INTO & ALONG QUARRY RD, PROCEED TO EXT & PICKUP & DROP OFF EN ROUTE - TURN RIGHT INTO & ALONG SESLOPES / WINGATE AVE, TURN LEFT INTO & ALONG QUARRY RD, PROCEED TO EXT & PICKUP & DROP OFF EN ROUTE - TURN RIGHT INTO & ALONG SEOLOPES / WINGATE AVE, TURN RIGHT INTO & ALONG BOBT LOCK, TURN RIGHT INTO & ALONG JELLICOE / TEDDER AVE TURN RIGHT INTO & ALONG LOUIS BOTHA AVE, TURN RIGHT INTO & ALONG BOBBY LOCK, TURN RIGHT ONTO LINKS RD, TURN LEFT INTO & ALONG TEDDER AVE, TURN RIGHT INTO & ALONG ROOSEVELDT ST, PROCEED INTO & ALONG WARTSKI DR PICK UP & DROP OFF PAEXT TO SEASLOPES, MARGATE HOSPITAL, SHOPRITE, PROCEED TO ERASMUS ST, TURN LEFT INTO & ALONG UPLAS RD TURN LEFT INTO & ALONG GROUP OFF ALONG MARINE DR TURN RIGHT INTO & ALONG R620 - PICK UP & DROP OFF ALONG R620 TURN RIGHT ONTO R102, TURN LEFT INTO & ALONG BAZLEY ST PICK UP & DROP NEXT TO PORT SHEPSTONE HIGH SCHOOL, PORT SHEPSTONE / HIBISCUS HOSPITAL, UGU WATER SUPPLY - TURN RIGHT INTO & ALONG CONNOR ST, TURN LEFT INTO & ALONG REVOLDT ST, TURN LEFT INTO & ALONG DENNIS SHEPSTONE ST. PICK UP & DROP OFF OPPOSITE PORT SHEPSTONE JUNIOR / SENIOR PRIMARY / SUID NATAL HIGH SCHOOL RETURN TO DENNIS SHEPSTONE ST. FICK UP & ALONG RYDER ST, TURN LEFT INTO & ALONG ESCOMBE ST / NELSON M&ELA DR, TURN RIGHT INTO PORT SHEPSTONE TAXI RANK.

	De Tr	ransport epartment: ansport ovince of KwaZulu-Natal		GAZETTE LGKZNG46-2023-FEB REGION: ALL		
1) 3)	Application Number Applicant: PP DLAM	IINI	2) 4)	Gazette Number: LGKZNG46-2023-FEB Applicant Address: P O BOX 1663		
	ID NO. 78010452940 Association: GAMA	63 LAKHE TAXI OWNERS ASSOCIATION		MANABA BEACH		
5)	Existing Licence Ho ID NO. NOT APPLIC	Ider: NOT APPLICABLE ABLE	6)	4276 Existing Licence Holder Address: NOT APPLICABLE		
7)	Type of application:	NEW OPERATING LICENCE	8)	Operating Licence Number: NOTAVAILABLE		
9)	Vehicle Type: MINIB Region: UGU-OGWI		10)	1 X 15 (SEATED) + 0 (STANDING)		
11) 12.1		NI 114 - GAMALAKHE TO PORT SHEPSTONE VIA SHELLY B	EACH R	QUTE DESRIPTION:		
	FROM GAMALAKHE PROCEED TO R620, SHEPSTONE STREE LEFT ONTO MBANG(ROAD, TURN RIGHT (STREET OR STRAIG ABOVE.	TOWNSHIP, OUR TAXIS PROCEED STRAIGHT TO ST MIC TURN RIGHT ONTO R012, TURN LEFT ONTO BAZLEY ST T AND BACK, TURN LEFT ONTO RYDER STREET, TURN I D VALLEY AND BACK, TURN LEFT ONTO ALBERVILLE RC DNTO N2 AND BACK TO R102, TURN LEFT ONTO MAIN H	HAELS REET, T LEFT ON AD, TUP ARDING	USING KNOX GORE ROAD, TURN LEFT ONTO MARINE DRIVE, URN RIGHT ONTO REYNOLD STREET, TURN LEFT ONTO DENNIS ITO BAZLEY STREET, TURN LEFT ONTO REYNOLD STREET, TURN RN LEFT ONTO UMZIMKHULU SUGAR MILL ROAD /OLD DURBAN THROUGH ESCOMBE STREET, TURN RIGHT ONTO REYNOLD ONTO R620 BACK TO GAMALAKHE USING THE ROUTE MENTIONED		
	PASSENGERS IN TH DRIVE IN NASH SER SHEPSTONE PROVIN SCHOOL, PORT SHE SHEPSTONE PRIMAR	E FOLLOWING AREA:- ST MICHAELS, SURF BAY, MYOLA VICE STATION, ESAVIDI TECHNICAL COLLEGE, ZEBRA-N VCIAL HOSPITAL, PORT SHEPSTONE POST OFFICE SHO PSTONE JUNIOR PRIMARY, PORT SHEPSTONE SENIOR RY, PORT SHEPSTONE SECONDARY SCHOOL, JAI HINDI	., BEAXH IBANGC PRITE C PRIMAF J PRIMAF	KWAXABA AND THEMBELIHLE PICKING AND DROPPING OFF I TERMINUS, DAWN VIEW, OLD MAC DONALD, SHELLY BEACH, O VALLEY, OGWINI REGIONAL OFFICE, PICKS PAY, PORT HECKERS, O.K. FURNITURE STORE, PORT SHEPSTONE HIGH RY, SUID-NATAL HOERSKOOL, SUID-NATAL PRIMERE SKOOL, PORT NRY, R.A. ENGAR PRIMARY, MARBURG PRIMARY, MERLEWOOD IARY AND MERLEWOOD PRE-PRIMARY SCHOOL. DECISION:		
12.2	2206EX22067A00056412 - GAMALAKHE TO PORT SHEPSTONE ROUTE DESCRIPTION: FROM GAMALAKHE TOWNSHIP, TURN LEFT ONTO IZOTSHA/ OLD MAIN BUSHVALE ROAD, TURN RIGHT ONTO R102, TURN LEFT ONTO MAIN HARDING ROAD TO ESCOMBE STREET, TURN RIGHT ONTO AIKEN STREET, TURN LEFT ONTO REYNOLD STREET, TURN LEFT ONTO BAZLEY STREET, TURN RIGHT ONTO NZ/R102, TURN LEFT ONTO R620, TURN LEFT ONTO MARINE DRIVE, TURN LEFT TO MARGATE TOWN, TURN RIGHT ONTO BAZLEY STREET, TURN ROAD, PROCEED ONTO WARTSKI DRIVE, PROCEED TO ROOSEVELDT ROAD, TURN LEFT ONTO TEDDER ROAD AND BACK, TURN LEFT ONTO BOBBY LOCK ROAD, TURN ONTO LOUIS BOTH AVENUE, TURN LEFT ONTO LINKS ROAD, PROCEED TO BOBBY LOCK ROAD, AND TURN RIGHT ONTO BUSHVALE ROAD OR FROM BOBBY LOCK ROAD TURN RIGHT TO LINKS ROAD, PROCEED TO BOBBY LOCK ROAD, AND TURN RIGHT ONTO BUSHVALE ROAD OR FROM BOBBY LOCK ROAD TURN RIGHT TO LINKS ROAD, PROCEED TO BOBBY LOCK COAD, AND TURN RIGHT ONTO BUSHVALE ROAD TO GAMALAKHE OR BACK TO PORT SHEPSTONE. STOPPING POINTS: PICK UP AND DROP OF PASSENGERS FROM THE FOLLOWING AREAS: GAMALAKHE TOWNSHIP, INKULU, QINABOUT, ESIGEDLENI, KWAXABA, EMQOLOMBENI, MARBURG, PORT SHEPSTONE TOWN, ZEBRA' MBANGO VALLEY, OGWINI REGIONAL OFFICE, NASH SERVICE STATION, PORT SHEPSTONE, SCOPITE CHNICAL COLLEGE, PORT SHEPSTONE HOSPITAL, PICK 'N PAY, PORT SHEPSTONE POST OFFICE, O.K. FURNITURE, SHOPRITE CHECKERS, OLD MAC DONALD, DAWN VIEW, BEACH TERMINUS, MYOLA, SURF BAY, ST MICHAEL'S SHELLY BEACH, ESKOM, IVUNGU, IKOMITI EZINYONINI, MANABA FEDERATED TIMBERS, BP GARAGE, ENGINE GARAGE, SPAR SUPERMARKET, MANABA, ENKONGWENI, MARGATE TOWN, CHECKERS, SHOPRITE TOWN, CHECKERS, SHOPRITE CHECKERS, MARGATE POLICE STATION, PICK 'N PAY, VILLAGE OF HAPPINESS, MARGATE SPORTS SCHOOL, MARGATE PROVINCIAL HOSPITAL, MARGATE PRE-PRIMARY, MARGATE PRIMARY, MARGATE AIRPORT, SOUTH COAST ACADEMY, KWAGXAGXA, EZINSIMBIN/ LUSTRE PLATING, KWAMALANDELA, MARGATE PRIMARY, MARGATE PRIMARY, MARGATE AIRPORT, SOUTH COAST ACADEMY, KWAGXAGXA, EZINSIMBIN/ LUSTRE PLATING, KWAMALANDELA, MARGATE PRIMARY, MARGATE PRIMARY, MARGATE AIRPORT, SOUTH					
12.3	2206EX22067A00056413 - GAMALAKHE TO PORT SHEPSTONE VIA IZOTSHA FROM GAMALAKHE TOWNSHIP PROCEED TO LAMALIA, TURN LEFT ONTO IZOTSHA/ BUSHVALE ROAD, PROCEED TO MARBURG, TURN LEFT ONTO HARDING ROAD/ N2 AND BACK, TURN LEFT ONTO UMZIMKHULU SUGAR MILL ROAD, TURN RIGHT ONTO ALBERSVILLE ROAD, TURN RIGHT ONTO MBANGO VALLEY ROAD AND BACK, TURN RIGHT ONTO ALBERSVILLE ROAD, PROCEED ONTO REYNOLD STREET, TURN RIGHT ONTO DENNIS PORT SHEPSTONE STREET, PROCEED TO MARINE DRIVE AND BACK, TURN RIGHT ONTO REYNOLD STREET, TURN RIGHT ONTO DENNIS PORT ONTO R102, TURN LEFT ONTO R102, TURN LEFT ONTO ALBERSVILLE ROAD, PROCEED ONTO REYNOLD STREET, TURN RIGHT ONTO DENNIS PORT ONTO R102, TURN LEFT ONTO R102, TURN LEFT ONTO ALBERSVILLE ROAD, PROCEED ONTO REYNOLD STREET AND BACK TO GAMALAKHE. STOPPING POINTS: GAMALAKHE - MARGATE TAXI OWNERS ASSOCIATION'S TAXIS TRANSPORT PASSENGERS FROM GAMALAKHE TOWNSHIP, IMKULU, QINABOUT, ESIGEDLENI, EMQOLOMBENIAND THEMBALIHLE FULL OF PASSENGERS PICKING AND DROPPING OF PASSENGERS IN THE FOLLOWING AREA IZOTSHA, EMNQAMULEZWENI, SKOGHEIM, MARBURG BATES AND PORT SHEPSTONE TOWN, PICK AND DROP OFF LEARNERS AT MARBURG SECONDARY, MELERWOOD SECONDARY, MELEWWOOD PRIMARY, RAE LEWOOD PRE-PRIMARY, MARBURG PRIMARY, A ENGAR PRIMARY, PORT SHEPSTONE PRIMARY, JAI HINDU PRIMARY, PORT SHEPSTONE SECONDARY, PORT SHEPSTONE JUNIOR AND SENIOR PRIMARY, SUID-NATAL HOERSKOOL. PORT SHEPSTONE PROVINCIAL HOSPITAL, PORT SHEPSTONE SCONDARY, PORT SHEPSTONE JUNIOR AND SENIOR PRIMARY, SUID-NATAL HOERSKOOL. PORT SHEPSTONE PROVINCIAL HOSPITAL, PORT SHEPSTONE HIGH SCHOOL, PICK 'N PAY, PORT SHEPSTONE POST OFFICE, O.K. FURNITURE, SHOPRITE CHECKERS AND BACK TO GAMALAKHE TOWNSHIP.					
12.4	MARGATE - GAMALA MARGATE USING MA ALEXANDER ROAD, ROAD, PROCEED TC LEFT ONTO BAZLEY STREET, AND BACK STREET, AND BACK STREET, TURN RIGHT THE SAME ROUTE A PASSENGERS FROM CHECKERS, MARGA MARGATE AIRPORT, ZINYOWINI, KOMITI SERVICE STATION, F N'PAY, PORT SHEPS SENIOR PRIMARY, S SENIOR PRIMARY, S	RINE DRIVE, TURN RIGHT ONTO ERAMUS ROAD, PROC TURN RIGHT ONTO TEDDER STREET, PROCEED TO LOI ROOSEVELDT STREET, WARSTKI DRIVE, TURN LEFT O STREET, TURN RIGHT ONTO CONNER STREET, TURN L TO RYDER STREET, TURN RIGHT ONTO ESCOMBE STR ONTO MBANUO VALLEY ROAD AND BACK, TURN LEFT ONTO N2 AND BACK. TURN LEFT ONTO MAIN HARDING S MENTIONED ABOVE. STOPPING POINTS: OUR TAXIS F I THE FOLLOWING AREAS: CHECKERS, PRIDE AND PRIL T SPORTS SCHOOL, MARGATE PRE - PRIMARY, VILLAG EZIMSIMBINI, /LUSTRE PLATINU, KWAMALANDELA, KW, ST MICHAEL'S, SURF BAY, ESKOM, SHELLY BEACH, M' 'OORT SHEPSTONE/ESYIDI TECHNICAL COLLEGE, DUWIN TONE HIGH SCHOOL, PORT SHEPSTONE PROVINCIAL F	PICK UP EED TO INTO R6 EFT ON EET, TU ONTO A ROAD, I ROAD, I R	POINT IN MARGATE TOWN PICK UP PASSENGERS FROM WARSTKI DRIVE, ROOSEVELDT STREET, TURN RIGHT ONTO HA AVENUE, LINKS ROAD, BOBBY LOCK AND BACK TO PETER 20, PROCEED TO MARINE DRIVE, TURN RIGHT ONTO R102, TURN TO REYNOLD STREET, TURN LEFT ONTO DENNIS SHEPSTONE RN LEFT ONTO ROBINSON STREET, TURN LEFT ONTO REYNOLD LBERSVILLE ROAD, TURN LEFT ONTO UMZIMKHULU/OLD DURBAN PROCEED TO ESCOMBE STREET, RETURN TO MARGATE USING UR PICK UP POINTS IN MARGATE PICK UP AND DROP OFF GATE TOWN, MARGATE POLICE STATION, PICK 'N PAY, SHOPRITE IAPPINESS, MARGATE PRIVATE HOSPITAL, EXTENSION 3&7, (A, SOUTH COAST ACADEMY, ENKONGWENI, MANABA, EACH TERMINUS, DRIVE INN, DAWN VIEWOLD MAC DONALD, NASH DNAL OFFICE, OSLO BEACH, /ZEBRA/ UMBAUGO VALLEY, PICK L, PORT SHEPSTONE JUNIOR PRIMARY, PORT SHEPSTONE ', PORT SHEPSTONE PRIMARY, MARBURG SECONDARY, AND		

		transport		GAZETTE
- Sh		Department:		LGKZNG46-2023-FEB
-	And	Transport Province of KwaZulu-Natal		REGION: ALL
12.5		0055111 - GAMALAKHE TO MARGATE.		
12.5	FROM GAMALAH TURN LEFT ONT PASS SEASLOP MARINE DRIVE, SHEPSTONE ST ONTO MBANGO RIGHT ONTO R1	KHE TAXI RANK, TURN RIGHT INTO BUS TO LOUIS BOTHA AVENUE, TURN RIGHT ES, PROCEED TO WARTSKI DRIVE, THR TURN RIGHT ONTO R102, TURN LEFT ON REET AND BACK, TURN LEFT ONTO RY VALLEY ROAD AND BACK TO ALBERSV 02 AND BACK, TURN LEFT ONTO MAIN	HVALE ROAD, TURN LEFT INTO BOBBY LOCK, TU INTO BOBBY LOCK, TURN, RIGHT ONTO LINKS F OUGH ERASMUS ROAD, TURN RIGHT ONTO MAI INTO BAZLEY STREET, TURN LEFT ONTO REYNC DER STREET, TURN IGHT ONTO ESCOMBE STF ILLE ROAD, TURN LEFT ONTO UMZIMKHULU SUC HARDING ROAD OR PROCEED TO R102 AND BAC	ROAD, TURN RIGHT ONTO ROOSEVELDT ROAD, RINE DRIVE, PROCEED TO R620 THROUGH TO DLD STREET, TURN LEFT ONTO DENNIS REET, TURN LEFT ONTO REYNOLD, TURN LEFT SAR MILL ROAD PROCEED TO MARBURG, TURN
	STOPPING POIN			
	UP AND DROPP HOSPITAL MAR(STATION, VILLA: EZINYONINI, IVL SERVICE STATIO PAY, PORT SHE SHEPSTONE HI SHEPSTONE PR	ING OFF PASSENGERS IN THE FOLLOW SATE SPORT SCHOOL, MARGATE PRE- JGE OF HAPPINESS, CHECKERS, PICK N UNGU, IKOMITI ST MICHAEL'S SURF BAY DN, PORT SHEPSTONE / ESAVIDI TECHI PSTONE PROVINCIAL HOSPITAL, PORT SH SCHOOL, PORT SHEPSTONE JUNIOI IMARY SCHOOL, PORT SHEPSTONE SE OL, R.A ENGAR PRIMARY SCHOOL, MEI	SIGEDLENI, EMQOLOMBENI, ESIKHALENI, THEMI IING AREA: MARGATE EXTENSION 387, EZINSIMI PRIMARY SCHOOL, MARGATE PRIMARY SCHOOL PAY, SHOPRITE CHECKERS, KWAMALANDELA, I SHELYS BEACH, MYOLA BEACH TERMINUS, OL NICAL COLLEGE, OGWINI REGIONAL OFFICE. OS SHEPSTONE POST OFFICE, SHOPRITE CHECKE PRIMARY SCHOOL, PORT SHEPSTONE SENIOF CONDARY SCHOOL, JAIHINDU PRIMARY SCHOOL RLEWOOD SECONDARY SCHOOL, MERLEWOOD	3// LUSTRE PLATING, MARGATE PRIVATE ., SOUTH COAST ACADEMY, MARGATE POLICE KWAGXAGXA, ENKONGWENI, MANABA, D MAC DONALD, DRIVE-IN, DAWN VIEW, NASH LO BEACH, ZEBRAMBANGO VALLEY, PICK 'N RS IN PORT SHEPSTONE TOWN, PORT PRIMARY, SUID-NATAL HOERSKOOL, PORT L, MARBURG SECONDARY SCHOOL, MARBURG
12.6	2206EX2206EZ0	0056417 - GAMALAKHE VIA MARGATE V	IA IVUNGU/ST MICHAEL/SHELLY BEACH/IZOTSH/	A ROUTE DESCRIPTION:
	ESKOM, SHELLY TO WARSTKI DF LOCK AND BACH ASSOCIATION'S QIMAABOUT, ES HAPPINESS, MA	Y BEACH AND BACK STILL USING MARIN NVE ONTO ROOSEVELDT STREET PICK (, USING THE SAME ROUTE AS MENTIO TAXIS PICK UP AND DROP OFF PASSEI IGEDLENI, KWAXABA, ST MICHAELS, SI RGATE PRIVATE HOSPITAL, MARGATE U, LUSTRE PLATING OR VIA ZOTSHA US	DNTO LAMALIA STRAIGHT TO ST MICHAEL'S, TUF IE DRIVE, TURN LEFT INTO MARGATE TOWN, TU ING UP AND DROPPING OF PASSENGERS, PROC NED - ABOVE BACK TO GAMALAKHE TOWNSHIP NGERS FROM GAMALAKHE TOWNSHIP, INKULU, HELLY BEACH, IVUNGU EZINYONINI, MANABA, EN SPORT SCHOOL, MARGATE PRE-PRIMARY, MAR SING BUSHYVALE ROAD ZOTSHA, TURN RIGHT C	RN RIGHT ONTO ERASMUS ROAD, PROCEED SEED ONTO TEDDER STREET, ACROSS BOBBY STOPPING POINTS: MARGATE - GAMALKHE THEMBALIHLE, EMQOLOMBENI, ENSAMUWINI, IKONGWENI, MARGATEIN TOWN, VILLAGE OF IGATE PRIMARY, SOUTH COAST ACADEMY,
12.7	KZPRERC27249	3/1 - 1.4 GAMALAKHE TO MARGATE		
	ALTERNATE RO	UTE 2		
	FORWARD JOUR			
	ALONG D202, TI 5 / VIENNA DR, E UVONGO — TUF OFF EN ROUTE SEASLOPES RD TURN LEFT INT(INTO AND ALON COLLINGWOOD RETIEF ST 67 — MC CULLUM RD AND ALONG TEDDEF DROP OFF NEX? PUBLIC LIBRAR' NORTH DR — PI 2 — 82 AND BAC LEFT INTO AND EMOYENI TAXI F	JRN LEFT INTO AND ALONG HILLSIDE C 30ND AVE / TURN RIGHT INTO AND ALC 30ND AVE / TURN RIGHT INTO AND ALC NR RIGHT INTO AND ALONG WADEBRID RETURN TO UVONGO DR TURN RIGHT , TURN LEFT INTO AND ALONG BAUHAN D AND ALONG AZALEA ST 9, 93, TURN L G WINGATE AVE, TURN LEFT INTO AND 184 44, TURN LEFT INTO AND ALONG R 29, TURN LEFT INTO AND ALONG ROO 89 — 1, TURN RIGHT INTO AND ALONG ROO 100000000000000000000000000000000000	ROUTE AS PER 1.4 ABOYE UP TO R620 AT ST M RESC., NOLANGENI RD 5 — 84, FAIRWAY 1— 17 NIG MARINE DR, TURN RIGHT INTO AND ALONG GE RD, TURN LEFT INTO AND ALONG PIONEER F INTO AND ALONG R620 PICK UP AND DROP OF F INTO AND ALONG R620 PICK UP AND DROP OF ALONG ALEXANDER AVE PICK UP AND DROP OF ALONG ALEXANDER AVE PICK UP AND DROP OF ALLY RD 36 —42 PICK UP AND DROP OFF EN RC SEVELDT ST, TURN LEFT INTO AND ALONG VAN LAWENSKI DR, TURN LEFT INTO AND ALONG VAN I AVE 45, TURN LEFT INTO AND ALONG VAN SEVELDT ST, TURN LEFT INTO AND ALONG VAN I AWENSKI DR, TURN LEFT INTO AND ALONG US RING AND BACK, PROCEED TO LOUIS E AND DROP OFF AT SEASLOPES TURN RIGHT INT N LEFT INTO AND ALONG MUNROE AVE 2 — 28 H DR 26, TURN LEFT INTO AND ALONG STURTG I DR 27 -2, PROCEED TO SEAVIEW RD 67 - 24, TU ROP OFF NEXT TO SHOPRITE — TURN RIGHT INT	TO VENICE DR / BERON DR / GRINDEWALD DR OSTEN DR 28, 32 – PICK UP AND DROP OFF AT R/UVONGO DR / D687 — PICK UP AND DROP ALONG R620 — TURN RIGHT INTO AND ALONG VLEFT INTO AND ALONG BAUHANIA AVE 15, K UP AND DROP OFF EN ROUTE TURN LEFT FF EN ROUTE — PROCEED INTO AND ALONG UTE — TURN RIGHT INTO AND ALONG PIET NIEKERK ST, TURN RIGHT INTO AND ALONG GI ONARD ST / BERMAN RD, TURN RIGHT INTO SOTHA AVE 2 — 26, TURN LEFT INTO AND OCTHA AVE 2 — 26, TURN LEFT INTO AND PICKUP AND DORO PF NEXT OT MARGATE JESSE DR, TURN LEFT INTO AND ALONG ALONG JENKINS, PROCED TO CAMPBELL RD IRN RIGHT INTO AND ALONG VALLEY RD, TURN
	RETURN ROUTE			
12.8		MALAKHE TOWNSHIP GENERALLY ALOI 33 - 1.5 GAMALAKHE TO SOUTH COAST	NG THE FORWARD ROUTE IN REVERSE.	
	FORWARD ROU			
	FROM APPROVE ROAD, AT THE T ALONG P200, TU PICK UP AND DE	ED TAXI RANK IN GAMALAKHE, TURN LE RAFFIC CIRCLE, YIELD LEFT, PROCEEL IRN RIGHT INTO AND ALONG P55, PRO(20P OFF NEXT TO SOUTH COAST TOY(EFT INTO AND ALONG RAY NKONYENI ROAD, PR INTO AND ALONG D2125 WHICH BECOMES P48 SEED WITH P55, TURN RIGHT ONTO ROUND ABC DTA — RETURN AND TURN LEFT ONTO ROUND – ROP OFF ZONE — PICK UP AND DROP OFF AT S	2, PROCEED WITH P482, TURN LEFT INTO AND DUT, TURN LEFT TO SOUTH COAST TOYOTA — – ABOUT, TURN RIGHT INTO AND ALONG P55,
	RETURN JOURN	IEY		
12.9		MALAKHE TOWNSHIP GENERALLY ALO 82 - 1.6 GAMALAKHE TO SHELLY BEACH	NG THE FORWARD ROUTE IN REVERSE.	
12.0	FORWARD JOUR			
	FROM APPROVE AT TRAFFIC, CIF	ED TAXI RANK IN GAMALAKHE TOWNSH RCLE YIELD LEFT, PROCEED TO D2125 V	IP, TURN LEFT INTO AND ALONG RAY NKONYEN WHICH BECOMES P482, PROCEED WITH P482, C ICHAEL'S — ON — SEA, ABRIE SPIES, ESKOM AN	ROSS P200 ONTO D202, TURN LEFT INTO AND
	RETURN JOURN	IEY		
	RETURN TO GAI	MALAKHE TOWNSHIP GENERALLY FOLI	OWING THE FORWARD ROUTE IN REVERSE.	

1		4	<u> </u>
M		transport	GAZETTE
4		Department:	LGKZNG46-2023-FEB
- 5		Transport	REGION: ALL
	ANTING STOR	Province of KwaZulu-Natal	
12.10	KZPRERC27406	31 - 1.7 GAMALAKHE TO EXT 3, 7 & 8	
	FORWARD JOUI	RNEY	
	TRAFFIC CIRCLI PROCEED WITH LEFT INTO AND AVE, TURN LEF FLAMBOYANT A	E YIELD LEFT, PROCEED INTO AND ALON P200, TURN LEFT INTO AND ALONG BOB ALONG WARTSKI DR / ROOSEVELDT ST - I INTO AND ALONG ALEXANDER AVENUE VE, AZALEA ST 9, 93, BAUHANIA AVE 15,	T INTO AND ALONG RAY NKONYENI ROAD, PROCEED WITH RAY NKONYENI ROAD, AT G D2125 WHICH BECOMES P482, PROCEED WITH P482, TURN RIGHT INTO AND ALONG P200, BY LOCK, PROCEED TO SHEPSTONE AVENUE - PICK UP AND DROP OFF EN ROUTE - TURN - PICK UP AND DROP OFF EN ROUTE - TURN RIGHT INTO AND ALONG TEDDER / JELLICOE TURN RIGHT INTO AND ALONG WINGATE AVENUE, TURN RIGHT INTO AND ALONG 'URN LEFT INTO AND ALONG FIR AVE 10, TURN RIGHT INTO AND ALONG BAUHANIA AVE 45, (UP AND DROP OFF EN ROUTE - TURN LEFT TO KWAMASINENGE / EXTENSION 8.
	RETURN ROUTE	1	
	RETURN TO GA	MALAKHE TOWNSHIP GENERALLY ALONG	THE FORWARD ROUTE IN REVERSE.
12.11	KZPRERC27407	78 - 1.1 GAMALAKHE TO MARGATE	
	FORWARD ROU	TE	
	THE TRAFFIC CI BUSHYVALE RD ROUTE TURN LE LEFT INTO AND PROCEED WITH	RCLE YIELD LEFT, PROCEED INTO AND A , TURN LEFT INTO AND ALONG BOBBY LC EFT INTO AND ALONG LOUIS BOTHA AVE, ALONG TEDDER AVE, TURN RIGHT INTO WARTSKI DR PICK UP AND DROP OFF NI	, TURN LEFT INTO AND ALONG RAY NKONYENI RD, PROCEED WITH RAY NKONYENI RD, AT LONG D2125 WHICH BECOMES P482, PROCEED WITH P482, TURN RIGHT INTO AND ALONG ICK, TURR RIGHT INTO AND ALONG TEDDER AVE AND BACK PICK UP AND DROP OFF EN TURN RIGHT INTO AND ALONG BOBBY LOCK, TURN RIGHT INTO AND ALONG LINKS RD, TURN AND ALONG ROOSEVELDT ST, PASS SEASLOPE PICK UP AND DROP OFF AT SEASLOPE XTT TO MARGATE HOSPITAL AND SHOPRITE CHECKERS - TURN RIGHT INTO AND ALONG XX T OXARGATE HOSPITAL AND SHOPRITE CHECKERS - TURN RIGHT INTO AND ALONG XX N PAY TURN LEFT INTO MARGATE / EMOYENI TAXI RANK.
	RETURN JOURN	IEY	
	RETURN TO GA	MALAKHE TOWNSHIP GENERALLY ALONG	G THE FORWARD ROUTE IN REVERSE.
12.12	KZPRERC27408	27 - 1.2 GAMALAKHE TO PORT SHEPSTON	IE / SHELLY BEACH
	FORWARD ROU	TE	
	WITH R620 PICK OFF NEXT TO P TURN LEFT INT SHEPSTONE JU	LUP AND DROP OFF ALONG R620 TURN F ORT SHEPSTONE HIGH SCHOOL, PORT S O AND ALONG REYNOLDT ST, TURN LEFT NIOR / SENIOR PRIMARY, SUID NATAL HI	ST MICHAEL'S USING KNOX GORE RD, TURN LEFT INTO AND ALONG MARINE DR, PROCEED IGHT INTO AND ALONG R102, TURN LEFT INTO AND ALONG BAZLEY ST PICK UP AND DROP HEPSTONE HOSPITAL, HIBISCUS HOSPITAL, TURN RIGHT INTO AND ALONG CONNOR ST, INTO AND ALONG DENNIS SHEPSTONE ST PICK UP AND DROP OFF NEXT TO PORT IS SCHOOL RETURN AND TURN LEFT INTO AND ALONG RYDER ST PICK UP AND DROP OFF O AND ALONG ESCOMBE ST / NELSON MANDELA DR, TURN RIGHT INTO PORT SHEPSTONE
	RETURN JOURN	IEY	
	RETURN TO GA	MALAKHE TOWNSHIP GENERALLY ALONG	THE FORWARD ROUTE IN REVERSE.
12.13	KZPRERC27408	76 - 1.3 GAMALAKHE TO PORT SHEPSTON	E
	FORWARD ROU	TE	
	EMQOLOMBENI INTO AND ALON LEFT INTO AND	NSANGWINI, MADLALA, OKHALWENI, TH G L1025 AND BACK TO D916, AT THE TRA	IT INTO AND ALONG RAY NKONYENI RD, (D916) PICK UP AND DROP OFF AT LNKULU, AFENI, QINABOUT, MSIKABA, RETURN AND PROCEED INTO AND ALONG D916, TURN LEFT FFIC CIRCLE YIELD LEFT, PROCEED INTO AND ALONG D2125, WHICH BECOMES P482, TURN ROUTE TURN RIGHT INTO AND ALONG N2, TURN LEFT INTO AND ALONG MAIN HARDING RD
	RETURN JOURN	ΙΕΥ	
	RETURN TO GA	MALAKHE TOWNSHIP GENERALLY ALONO	G THE FORWARD ROUTE IN REVERSE.
12.14	KZPRERC27409	25 - 1.4 GAMALAKHE TO PORT SHEPSTON	E
	FORWARD ROU	TE	
	PROCEED TO D ROUTE PROCEE HLANGANANI PI LEFT INTO AND NEXT TO JAI HIM BACK PICK UP A AND ALONG DE	2125 WHICH BECOMES P482, PROCEED T ED WITH BUSHYVALE RD, TURN LEFT INT RIMARY / MERLEWOOD PRE- PRIMARY, M ALONG UMZIMKHULU SUGAR MILL RD (P ID AND PORT SHEPSTONE SECONDARY IND DROP OFF NEXT TO PORT SHEPSTO NNIS SHEPSTONE ST - PICK UP AND DRO	I INTO AND ALONG RAY NKONYENI RD (D916), AT THE TRAFFIC CIRCLE YIELD LEFT, O LAMALIA, TURN LEFT INTO AND ALONG BUSHYVALE RD PICK UP AND DROP OFF EN D AND ALONG N2 AND BACK PICK UP AND DROP OFF NEXT TO MERLEWOOD SECONDARY, ARBURG SECONDARY, MARBURG PRIMARY, RA ENGAR PRIMARY, JAI HIND PRIMARY TURN 464), TURN RIGHT INTO AND ALONG PELICAN / ALBERSVILLE RD PICK UP AND DROP OFF PROCEED WITH ALBERSVILLE RD, TURN RIGHT INTO AND ALONG MBANGO VALLEY RD AND VE PRIMARY - TURN RIGHT INTO AND ALONG MEMORIAL / REYNOLDT ST, TURN RIGHT INTO P OFF NEXT TO PORT SHEPSTONE JUNIOR / SENIOR PRIMARY, SUID - NATAL HIGH SCHOOL – ROCEED INTO PORT SHEPSTONE TAXI RANK.
	RETURN JOURN	ΙΕΥ	
	RETURN TO GA	MALAKHE TOWNSHIP GENERALLY ALONG	THE FORWARD ROUTE IN REVERSE.

		transport Department: Transport Province of KwaZulu-Natal	GAZETTE LGKZNG46-2023-FEB REGION: ALL		
12.15	KZPRERC274097	'4 - 1, 5 GAMALAKHE TO MARGATE / IZOTSHA / IVUI	NGU /ST MICHAELS / SHELLY BEACH		
	FORWARD ROU	ſE			
	NSANGWINI, QIN AT MSIKABA, TU ONTO D21251 / F ALONG R620 / M ALONG R620 / M ALONG P196 PIC SHELLY BEACH INTO AND ALON CHECKERS, MAI TURN RIGHT ON	IABOUT, ESIGEDLENI, KWAXABA, KWAMADLALA US RN RIGHT ONTO P55, TURN RIGHT ONTO R620, PR 442, TURN LEFT ONTO P200 PICK UP AND DROP O ARINE DR, OR ALTERNATIVELY FROM LZOTSHA PI K UP AND DROP OFF EN ROUTE TURN RIGHT ONT PICK UP AND DROP OFF OPPOSITE ESKOM, SURF 3 UPLANDS / ERASMUS RD PICK UP AND DROP OF GATE PRIVATE HOSPITAL - PROCEED ONTO WAR	ND ALONG D916 - PICK UP COMMUTERS AT LNKULU, GUGULETHU, EMQOLOMBENI, SING D916, RETURN AND TURN LEFT INTO AND ALONG L1025 PICK UP COMMUTERS OCEED TO MARGATE / EXT 3, 7 & 8 OR ALTERNATIVELY FROM D916 PROCEED FF EN ROUTE TURN RIGHT ONTO R39 / P55 / L2OTSHA RD, TURN RIGHT INTO AND ROCEED WITH P200, TURN RIGHT INTO AND ALONG N2, TURN LEFT INTO AND O R102, TURN LEFT ONTO R620 – PICK UP AND DROP OFF EN ROUTE PROCEED TO BAY, ST MICHAEL'S, LVINGU, MANABA TURN LEFT ONTO MARINE DR, TURN RIGHT FOPOSITE OLD PRICE AND PRIDE, MARGATE POLICE STATION, PICK N PAY, TSKI / LAWENSKI DR - TURN LEFT ONTO ROOSEVELDT / TEDDER / JELICOE AVE, JRN LEFT ONTO LOUIS BOTHA AVE, TURN RIGHT ONTO LAWENSKI / WARTSKI DR,		
	RETURN JOURN	EY			
	RETURN TO GAN D2125 AND D916		RWARD ROUTE IN REVERSE USING MAINLY R620, R102, P196, P200 AND P482 /		
12.16	KZPRERC274136	6 - 1.1 GAMALAKHE TO PORT SHEPSTONE			
	FORWARD JOUF	NEY			
	TRAFFIC CIRCLE TURN RIGHT INT L 1025, RETURN UP AND DROP C SKOGHEIM — TI DROP OFF NEXT TURN RIGHT INT WATTLE DR, TU ALONG DEEP V/	E, YIELD LEFT, PROCEED INTO AND ALONG D2125 (O AND ALONG RAY NKONYENI ROAD, TURN RIGHT AND TURN LEFT INTO AND ALONG 02125, WHICH E FF NEXT TO IZOTSHA PRIMARY — PROCEED WITH IRN LEFT INTO AND ALONG N2 — PICK UP AND DR TO HLANGANANI PRIMARY — RETURN TO N2 AND O AND ALONG PINE ST — PICK UP AND DROP OFF RN LEFT INTO AND ALONG PALM DR, N2, PROCEEL LE RD — PICK UP AND DROP OFF NEXT TO MARBI - PICK UP AND DROP OFF EN ROUTE — PROCEED	D ALONG RAY NKONYENI ROAD (0916 PROCEED WITH RAY NKONYENI ROAD, AT DR ALTERNATIVELY, FROM APPROVED TAXI RANK IN GAMALAKHE TOWNSHIP, I NTO AND ALONG 11025 — PICK UP AND DROP OFF EN ROUTE — PROCEED WITH SECOMES P482, PROCEED WITH P482, TURN LEFT INTO AND ALONG P200 — PICK I P200 — PICK UP AND DROP OFF ALONG P200 EG IZOTSHA, EMNQAMULEZWENI, OP OFF NEXT TO MERLEWOOD SECONDARY — PROCEED WITH N2 — PICK UP AND D TURN LEFT INTO AND ALONG PALM DR. TURN LEFT INTO AND ALONG WATTLE DR NEXT TO MERLEWOOD PRIMARY AND MERLEWOOD PRE-PRIMARY — RETURN TO D TO MARBURG — PICK UP AND DROP OFF EN ROUTE — TURN LEFT INTO AND JRG SECONDARY — RETURN AND TURN LEFT INTO AND ALONG N2, P196 (MAIN WITH P196, TURN LEFT INTO AND ALONG N2, P196 (MAIN WITH P196, TURN LEFT INTO AND ALONG SLIPWAY ST, TURN RIGHT INTO PORT		
	RETURN JOURNEY				
	RD TURN RIGHT OFF NEXT TO HI ALONG PINE ST- ALONG WATTLE ALONG P200, TU LL 025 PICK UP AND DROP OFF	INTO AND ALONG N2 — PICK UP AND DROP OFF N ANGANANI PRIMARY — RETURN INTO AND ALONC – PICK UP AND DROP OFF NEXT TO MERLEWOOD DR, PALM DR, N2, AT MARBURG TURN RIGHT INTO RN RIGHT INTO AND ALONG P482, PROCEED TO D ND DROP OFF ALONG 1.41025 — RETURN AND TU	TO AND ALONG SLIPWAY ST, TURN RIGHT INTO AND ALONG P196 (MAIN HARDING IEXT TO MERLEWOOD SECONDARY — PROCEED WITH N2 — PICK UP AND DROP 5 N2, TURN LEFT INTO AND ALONG PALM DR, WATTLE OR, TURN RIGHT INTO AND PRIMARY AND MERLEWOOD PRE — PRIMARY, RETURN AND TURN LEFT INTO AND 0 AND ALONG P200 — PICK UP AND DROP OFF ALONG P200 — PROCEED INTO AND 2125 / RAY NKONYENI ROAD, TURN RIGHT INTO AND ALONG LL 025, PROCEED WITH IRN RIGHT INTO AND ALONG D916, TURN LEFT INTO AND ALONG DL 089 — PICK UP ND ALONG D916, TURN RIGHT INTO AND ALONG A2413, A2410, A2409, A2408, A2407		
12.17	KZPRERC274136	6/1 - 1.1 GAMALAKHE TO PORT SHEPSTONE			
	ALTERNATE RO	JTE 1			
	CRESTON COLL TURN RIGHT INT RETURN INTO A AND ALONG DEN SHEPSTONE ST LEFT INTO AND	EGE — PICK UP AND DROP OFF ALONG D440 — TU O AND ALONG RI 02, TURN LEFT INTO AND ALONG ND ALONG BAZLEY ST — TURN RIGHT INTO AND A INIS SHEPSTONE ST — PICK UP AND DROP OFF N TURN LEFT INTO AND ALONG VOORTREKKER ST	PER 1.1 ABOVE UP TO SKOGHEIM, TURN RIGHT INTO AND ALONG D440 TO IRN LEFT INTO AND ALONG MARINE DR PICK UP AND DROP OFF ALONG R620 — I BAZLEY ST PICK UP AND DROP OFF NEXT TO PORT SHEPSTONE HOSPITAL — LONG CONNOR ST, TURN LEFT INTO AND ALONG REYNOLDT ST, TURN LEFT INTO EXT TO PORT SHEPSTONE JUNIOR / SENIOR PRIMARY — PROCEED WITH DENNIS — PICK UP AND DROP NEXT TO SUID — NATAL HIGH SCHOOL —RETURN AND TURN AND ALONG RYDER ST — PICK UP AND DROP OFF NEXT TO SHOPRITE AND TOTAL		
	RETURN JOURN	EY			
		ALAKHE TOWNSHIP GENERALLY ALONG THE FOR	RWARD ROUTE IN REVERSE.		
12.18		6/2 - 1.1 GAMALAKHE TO PORT SHEPSTONE			
	ALTERNATE RO				
	WHITE CITY — P EN ROUTE — RE HIND AND PORT	ICK UP AND DROP OFF NEXT TO COVENANT CHUF TURN TO WHITE CITY, CROSS P464 AND JOIN PEL	PER 1.1 ABOVE UP TO MARBURG, PROCEED INTO AND ALONG P464, PROCEED TO CCH — PROCEED INTO AND ALONG STRELITZIARD ST — PICK UP AND DROP OFF ICAN ST, TURN RIGHT ONTO ALBERSVILLE RD — PICK UP AND DROP OFF NEXT JAI ERSVILLE RD, TURN LEFT INTO AND ALONG MEMORIAL / REYNOLDT ST, TURN RANK		
	OR				
	ALTERNATIVELY				
	PICK UP AND DF	OP OFF EN ROUTE - PROCEED WITH DL 014 AND	PER 1.1 ABOVE UP TO SKOGHEIM, TURN LEFT INTO AND ALONG D247, DL 014 — TURN RIGHT INTO AND ALONG N2 — PICK UP AND DROP OFF EN ROUTE — TURN AY ST, TURN RIGHT INTO PORT SHEPSTONE TAXI RANK.		
	RETURN JOURN	EY			
	RETURN TO GAN	ALAKHE TOWNSHIP GENERALLY ALONG THE FOR	RWARD ROUTE IN REVERSE.		

CONTINUES ON PAGE 130 OF BOOK 2

Printed by and obtainable from the Government Printer, Bosman Street, Private Bag X85, Pretoria, 0001. Contact Centre Tel: 012-748 6200. eMail: info.egazette@gpw.gov.za Publications: Tel: (012) 748 6053, 748 6061, 748 6065

This gazette is also available free online at www.gpwonline.co.za



KwaZulu-Natal Province KwaZulu-Natal Provinsie

ISIFUNDAZWE SAKWAZULU-NATALI

Provincial Gazette • Provinsiale Koerant • Igazethi Yesifundazwe


(Registered at the post office as a newspaper) • (As 'n nuusblad by die poskantoor geregistreer) (Irejistiwee njengephephandaba eposihhovisi)

Vol: 17

PIETERMARITZBURG 16 MARCH 2023 16 MAART 2023

No: 2520

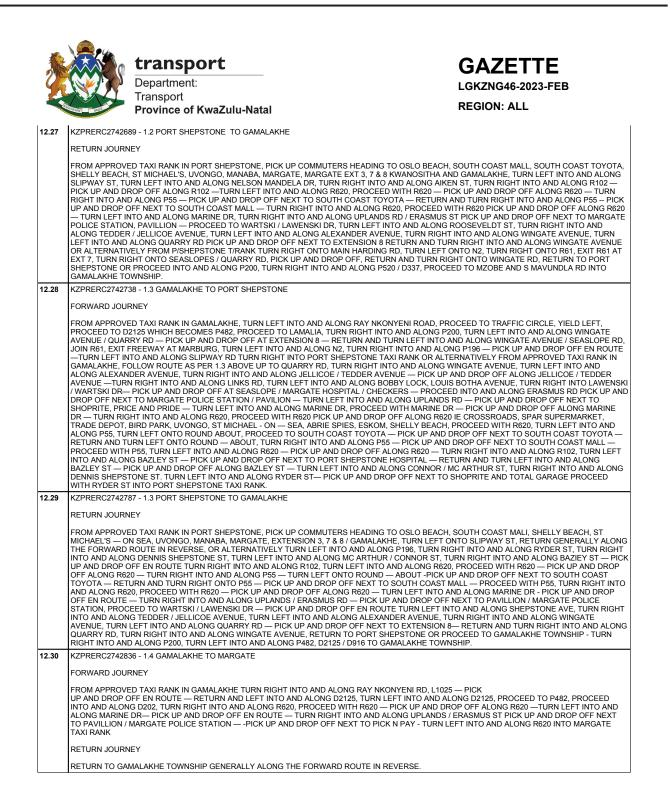
Part 2 of 3



a

		transport Department: Transport Province of KwaZulu-Natal		GAZETTE LGKZNG46-2023-FEB REGION: ALL
12.19	KZPRERC274136	66/3 - 1.1 GAMALAKHE TO PORT SHEPST	ONE	
	ALTERNATE RO	UTE 3		
	TURN RIGHT INT TO SOUTH COAS LEFT INTO AND TURN LEFT IN NEXT TO RADIO RD, JOIN MITCH SHEPSTONE TA	TO AND ALONG P55, TURN RIGHT ONTO I ST TOYOTA — RETURN ONTO ROUND — ALONG R620, TURN LEFT INTO AND ALO TO AND ALONG ENTERPROSE / LALA RD SUNNY SOUTH, UGU MUNICIPALITY DIS ELL DR, PROCEED INTO AND ALONG DE	P, FOLLOW ROUTE AS PER 1.1 ABOVE UP TO IZO ROUND ABOUT, TURN LEFT ONTO SOUTH COA ABOUT, TURN RIGHT INTO AND ALONG P55 P NG UMDONI ST / HAAKON ST / SANDDUNE LN AN TURN RIGHT INTO AND ALONG RANGE RO, LAL ASTER MANAGEMENT CENTRE PROCEED WITI NNIS SHEPSTONE ST, TURN LEFT INTO AND ALO	IST TOYOTA — PICK UP AND DROP OFF NEXT ICK UP AND DROP OFF EN ROUTE — TURN ID BACK PICK UP AND DROP OFFEN ROUTE A RD, ALESUND RD PICK UP AND DROP OFF H N2, TURN LEFT INTO AND ALONG QUARRY
	OR			
	ALTERNATIVELY	1		
	OFF ALONG LL C N2 — PICK UP A	25 — TURN RIGHT INTO AND ALONG P5	OUTE AS PER 1.1 UP TO D916, TURN RIGHT INTO 5, PROCEED WITH P55 AND TURN LEFT INTO AND NTO AND ALONG MAIN HARDING RD — PICK UP SHEPSTONE TAXI RANK.	D ALONG P200, TURN RIGHT INTO AND ALONG
	RETURN JOURN	EY		
			URN TO GAMALAKHE TOWNSHIP GENERALLY AL	LONG THE FORWARD ROUTE IN REVERSE.
12.20	KZPRERC274136	66/4 - 1.1 GAMALAKHE TO PORT SHEPST	ONE	
	ALTERNATE RO	UTE 4		
	INTO AND ALON AND DROP OFF AND ALONG SE/ INTO AND ALON NITO AND ALON AND ALONG MKI INTO AND ALON R102, TURN RIG PICK UP AND DF PICK UP AND DF RYDER ST INTO	G ROBIN RD / STRELITZIA RD / JACARAN ALONG R620 - TURN LEFT INTO AND ALC WARD LN 57, KING HARON RD 5, R620, I G ABINGDON ST — PICK UP AND DROP / G OLD DURBAN RD OR MGAZI AVENUE, HUHLWA RD / MDONI RD, TURN RIGHT IN G COMMERCIAL RD, PROCEED AND TUF HT INTO AND ALONG AIKEN ST — PICK L 30P OFF ALONG P464 — PROCEED WITH 30P OFF EN ROUTE TURN LEFT INTO AN PORT SHEPSTONE TAXI RANK.	ROUTE AS PER 1.1 ABOVE UP TO IZOTSHA, TURN DA RD, PROCEED INTO AND ALONG STOTT ST, T ING LENA RD / HARRISON DR, TURN LEFT INTO / X102 —PICK UP AND DROP OFF NEXT TO PORT S PF NEXT TO SPAR SUPERMARKET AND ALONG PROCEED TO PARK RD OR TURN LEFT INTO AND ITO AND ALONG RETHMAN DR, R102 OR FROM R N LEFT INTO AND ALONG R102 — PICK UP AND I IP AND DROP OFF ALONG AIKEN ST — TURN RIG P464, TURN LEFT ONTO PELICAN ST, TURN RIGI D ALONG MEMORIAL / REYNOLDT ST, TURN RIGI	TURN LEFT INTO AND ALONG R620 — PICK UP AND ALONG UMDONI RD 7, TURN RIGHT INTO SHEPSTONE COUNTRY CLUB — TURN LEFT ABINGDON ST - RETURN AND TURN RIGHT DALONG MICHWOOD RD, TURN RIGHT INTO XETHMAN DR. PROCEED AND TURN RIGHT DROP OFF ALONG R102 — PROCEED WITH SHT INTO AND ALONG ALBERSVILLE RD —
	RETURN JOURN	EY		
			LAKHE TOWNSHIP GENERALLY ALONG THE FOR	WARD ROUTE IN REVERSE.
12.21	KZPRERC274136	66/5 - 1.1 GAMALAKHE TO PORT SHEPST	ONE	
	ALTERNATE RO	UTE 5		
	PROCEED WITH P196, TURN LEF TURN LEFT INTO ALONG CRESCE	P55, TURN LEFT INTO AND ALONG R61, T INTO AND ALONG PROTEA ST, CROSS O AND ALONG OCEAN VIEW TO RA ENGA NT ST, CROSS P464, TURN LEFT INTO A	P. FOLLOW ROUTE AS PER 1.1 ABOVE UP TO IZO EXIT FREEWAY AT MARBURG, TURN LEFT INTO, 1964, PROCEED INTO AND ALONG DAIRY ST, TU R PRIMARY — PICK UP AND DROP OFF EN ROUT VD ALONG DEEP VALE RD / ANDREASON ST — P (NOLDT ST / P196 / MANDELA EXTENSION AND R	AND ALONG N2, TURN LEFT INTO AND ALONG IRN RIGHT INTO AND ALONG FRIESLAND DR, TE — RETURN AND TURN LEFT INTO AND ICK UP AND DROP OFF ALONG ANDREASON
	RETURN JOURN	EY		
	RETURN TO GAM	MALAKHE TOWNSHIP GENERALLY ALON	G THE FORWARD ROUTE IN REVERSE.	
12.22	KZPRERC274249	93 - 1.4 GAMALAKHE TO MARGATE		
	ALTERNATE RO	UTE 1		
	FORWARD JOUF	RNEY		
	TURN LEFT INTO KWAMADLALA – INTO AND ALON ALONG R620, TU TO PAVILLION A FROM APPROVE BUCKINGHAM R	D AND ALONG D916 — PICK UP AND DRO – TURN RIGHT INTO AND ALONG A2407, . G L1025 — PICK UP AND DROP OFF EN F JRN LEFT INTO AND ALONG MARINE DR ND MARGATE POLICE STATION — TURN ED TAXI RANK IN GAMALAKHE, FOLLOW I D, TURN LEFT INTO AND ALONG MITCHE	ROUTE AS PER 1.4 ABOVE UP TO D916, TURN LE P OFF AT GUGULETHU, SANGWENI, OKHALWENI A2408, A2409, A2410 AND A2413, RETURN AND P4 COUTE PROCEED AND TURN RIGHT INTO AND AL — TURN RIGHT INTO AND ALONG UPLANDS / ER LEFT INTO AND ALONG R620, TURN LEFT INTO E ROUTE AS PER 1.4 ABOVE UP TO P55 (SOUTH CC L / GREY / QUEEN ST, TURN RIGHT INTO AND A PICK UP AND DROP OFF ALONG R620 PROCEEL	I, ENSANGWINI,EMQOLOMBENI, AND ROCEED INTO AND ALONG D916, TURN LEFT .ONG P55, R620 PICK UP AND DROP OFF ASMUS ST— PICK UP AND DROP OFF NEXT EMOYENI TAXI RANK OR ALTERNATIVELY DAST MALL), TURN RIGHT INTO AND A LONG BUGLE RD, TURN LEFT INTO AND A
	RETURN JOURN	EY		
	RETURN TO GAN	MALAKHE GENERALLY ALONG THE FOR	VARD ROUTE IN REVERSE.	

		transport Department: Transport Province of KwaZulu-Natal		GAZETTE LGKZNG46-2023-FEB REGION: ALL
12.23	KZPRERC27424	93/2 - 1.4 GAMALAKHE TO MARGATE		
	ALTERNATE RO	UTE 3		
	FORWARD JOUI	RNEY		
	LEFT INTO AND PICK UP AND DI AND ALONG BO LEFT INTO AND SEASLOPE, MAI AND ALONG HA ALONG STEYNS RIGHT INTO AND ALON TURN LEFT INTO 29, RIDGE RD 9,	ALONG WINGATE AVE, TURN RIGHT INTO A ROP OFF EN ROUTE — TURN LEFT INTO AN NZAIER ST 20, TURN RIGHT INTO AND ALON ALONG LOUIS BOTHA 8 TO LEONARD RD 53 RGATE SPORT'S SCHOOL - TURN LEFT INT RCOURT ST, TURN LEFT INTO AND ALONG 6 RD, PROCEED TO MOURANTE RD, TURN R D ALONG WARTSKI / LAWENSKI DR 63, TURI IG TURNBULL RD — PICK UP AND DROP OF O AND ALONG MARINE DR OR ALTERNATIVI	IND ALONG ALEXANDER AVE, TURN RIGHT IN D ALONG PETER RD, TURN RIGHT INTO AND 05 FREDERICK RD 79, 49, 26, TURN LEFT INT 3, TURN LEFT INTO AND ALONG SHEPSTONE 0 AND ALONG LAWENSKI DR, TURN RIGHT IN KRUGER RD, TURN LEFT INTO AND ALONG B IGHT INTO AND ALONG HARCOURT ST. TURI N RIGHT INTO AND ALONG WINDSOR AVE 1 F EN ROUTE — CROSS R620 AND JOIN NATI ELY TURN LEFT INTO AND ALONG HOMESTE L RD 60, TURN LEFT INTO AND ALONG ERAS	NTO AND ALONG O'RELLY RD, TURN LEFT INTO ROWN'S RD, AND BACK TURN RIGHT INTO AND N RIGHT INTO AND ALONG O'REILLY RD, TURN TO ELGIN PL. CARILSE CRESC, TURN RIGHT
	RETURN ROUTE	Ē		
		MALAKHE GENERALLY ALONG THE FORWA	RD ROUTE IN REVERSE.	
12.24	KZPRERC27424	93/3 - 1.4 GAMALAKHE TO MARGATE		
	ALTERNATE RO	UTE 4		
	FORWARD JOUI	RNEY		
	INTO AND ALON PROCEED WITH LOCK, TURN LE ONTO QUARRY R620 — PICK UF UPLANDS / ERA PICK UP AND DF RETURN JOURN	IG P520, TURN RIGHT INTO AND ALONG D33 I MZOBE RD, TURN LEFT INTO AND ALONG I FT ONTO LINKS RD / TEDDER AVE, PROCEE RD — PICK UP AND DROP OFF AT EXTENSI 2 AND DROP OFF ALONG R620 - TURN LEFT SMUS RD — PICK UP AND DROP OFF NEXT ROP OFF NEXT TO PICK N PAY — TURN LEF JEY	17, PROCEED TO MZOBE RD — PICK UP AND D337 / P520, TURN RIGHT INTO AND ALONG F D AND TURN LEFT ONTO ALEXANDER AVE, ON 8 — RETURN AND TURN LEFT INTO AND INTO AND ALONG MARINE DR— PICK UP AN TO PAVILLION AND MARGATE POLICE STATI T INTO EMOYENI TAXI RANK.	P200, TURN LEFT INTO AND ALONG BOBBY TURN RIGHT ONTO WINGATE AVE, TURN LEFT ALONG SEASLOPE RD, TURN RIGHT ONTO ID DROP OFF EN ROUTE — TURN RIGHT ONTO ION — TURN LEFT INTO AND ALONG R620 —
12.25		T 3 & 7, KWANOSITHA AND GAMALAKHE GE 93/4 - 1.4 GAMALAKHE TO MARGATE	NERALLY ALONG THE FORWARD ROUTE IN F	REVERSE.
12.25	ALTERNATE RO			
	FORWARD JOUI			
	FROM GAMALAH LUSTRE PLATIN PIONEER RD, TU CRANE RD, TUR SETTLERS RD, I TO CHIDDINGS1	KHE TAXI RANK, FOLLOW ROUTE AS PER 1. IG, EZINSIMBINI, AND CHRISTIAN COLLEGE URN LEFT INTO AND ALONG JULIA RD, TURI RN LEFT INTO AND ALONG CAPTAIN DAVIES RETURN TO CAPTAIN DAVIES RD, TURN RIC TONE RD, RETURN TO PIONEER RD, TURN L D ALONG P200, TURN LEFT INTO AND ALON	TURN LEFT INTO AND ALONG PIONEER RD / N RIGHT INTO AND ALONG CHARLES ADAMS RD, TURN RIGHT INTO AND ALONG HALSTE	RD, TURN LEFT INTO AND ALONG JOHN RD RD, TURN LEFT INTO AND ALONG K UP AND DROP OFF EN ROUTE — PROCEED ROP OFF EN ROUTE- PROCEED AND TURN
	RETURN TO GA	MALAKHE GENERALLY ALONG THE FORWA	RD ROUTE IN REVERSE.	
12.26	KZPRERC27425	91 - 1.2 GAMALAKHE TO PORT SHEPSTONE		
	FORWARD JOUI	RNEY		
	ROUTE PROCELE AND ALONG QU AND DROP OFF FREEWAY AT M TURN RIGHT IN' ALONG WINGAT AND DROP OFF MIDDLE SCHOO WARTSKI DR — OFF NEXT TO S — PROCEED WI AND DROP OFF	ED TO MZOBE RD, TURN LEFT INTO AND AL IARRY RD (EXTENSION 8) — PICK UP AND E EN ROUTE — RETURN AND PROCEED WITT ARBURG, TURN LEFT INTO AND ALONG N2, TO PORT SHEPSTONE TAXI RANK OR ALTEI TE AVENUE, TURN LEFT INTO AND ALONG A EN ROUTE — TURN LEFT INTO AND ALONG O L — TURN LEFT INTO AND ALONG LOUIS B PICK UP AND DROP OFF NEXT TO SEASIOF IARGATE POLICE STATION AND PAVILLION A IGHT INTO AND ALONG R620 OUTH COAST TOYOTA — RETURN AND TUP ITH P55, TURN LEFT INTO AND ALONG R620 NEXT TO PICK N PAY — TURN LEFT INTO AND ALONG R620	ONG D337, P520, P200, TURN RIGHT INTO AN DROP OFF EN ROUTE — RETURN AND TURN 4 QUARRY RD, TURN LEFT INTO AND ALONG P196 — PICK UP AND DROP OFF ALONG P13 RNATIVELY FOLLOW ROUTE AS PER 1.2 ABO LEXANDER AVENUE, TURN RIGHT INTO AND B ROOSEVELDT ST / CHRISTOPHER ST / LION DTHA AVENUE, TURN RIGHT INTO AND ALONG PE, MARGATE HOSPITAL, CHECKERS — PRO - TURN LEFT INTO AND ALONG UPLANDS RE AND DROP OFF ALONG R620 — TURN LEFT I IN RIGHT INTO AND ALONG P55 — PICK UP AND DROP GAND DROP OFF ALONG R620 — " M ALONG AIKEN ST — PICK UP AND DROP	IG WARTSKI / LAWENSKI DR. PROCEED WITH CEED TO ERASMUS ST — PICK UP AND DROP 0, MARINE DR— PICK UP AND DROP OFF EN INTO AND ALONG P55 — PICK UP AND DROP AND DROP OFF NEXT TO SOUTH COAST MALL TURN RIGHT INTO AND ALONG R102 — PICK UP





		transport Department: Transport Province of KwaZulu-Natal		GAZETTE LGKZNG46-2023-FEB REGION: ALL
	SULLING SULLING			
1) 3)	Applicant: PP D ID NO. 7801045		2) 4)	Gazette Number: LGKZNG46-2023-FEB Applicant Address: P O BOX 1663 MANABA BEACH
5)	Existing Licenc ID NO. NOT APP	e Holder: NOT APPLICABLE PLICABLE	6)	4276 Existing Licence Holder Address: NOT APPLICABLE
7)	Type of applica	tion: NEW OPERATING LICENCE	8)	Operating Licence Number: NOTAVAILABLE
9)	Vehicle Type: N		10)	1 X 15 (SEATED) + 0 (STANDING)
11)	Region: UGU-O			
12.1	FORWARD ROU FROM APPROVI INTO REYNOLD PROCEED ALON AMANZIMITOTI A AT ISIPINGO, RE ALONG MA AND RANK 61A ON B RETURN ROUTE FROM APPROVI STREET AND TL ALONG N2 PASS STREET LEFT IN	ED TAXI RANK PORT SHEPSTONE PROCEED ALONG RYDER S STREET PROCCED AND TURN LEFT INTO CONNER STREE IG R102 AFTER MHLUNGWA BRIDGE TURN RIGHT TO JOIN I ND TURN LEFT INTO M4, PROCEED ALONG N2 AND TURN L UNION, MEGA CITY, WEMA AND PROCEED ALONG ANF TUF COSS SMITH (ANTON LEMBEDE STREET), CROSS WEST S ROOK STREET OFF-LOAD PASSENGERS. E TAXI RANK 61A BROOK STREET PROCEED AND JOIN WE I'RN RIGHT INTO SMITH STREET (ANTON LEMBEDE) PROCE UMTHWALUME, PROCEED TURN LEFT INTO R102, PROCE	IT, PROC J2, PROC EFT INTO RN RIGH TREET (ST STRE ED TURN ED PASS REET TU	TURN LEFT INTO DENIS SHEPSTONE STREET AND TURN RIGHT IEED AND TURN RIGHT INTO AIKEN STREET JOIN R102 NORTH, SEED ALONG AND PASS SCOTTBURGH, PASS UMKOMAAS, PASS M4 OR TURN LEFT INTO JOINER ROAD, PROCEED AND OFF-LOAD T INTO HIMALAYA ROAD AND TURN LEFT JOIN M4 PROCEED DR PIXLEY KASEME) AND JOIN BROOK STREET, PROCEED TO ET (DR PIXLEY KASEME) AND PROCEED TURN RIGHT INTO BROAD I LEFT TO M4 SOUTH PROCEED AND JOIN N2 SOUTH, PROCEED HIBBERDENE PROCEED ALONG R102 TURN RIGHT INTO AIKEN IRN LEFT INTO DENIS SHPESTONE TURN RIGHT INTO AIKEN IRN LEFT INTO DENIS SHPESTONE TURN RIGHT INTO RYDER N THE ROAD BEFORE DESTINATION.
12.2	FORWARD ROU FROM PORT SH IZINGOLWENI, H RIGHT INTO UM RETURN: FROM APPROVI TSOLO, QUMBU	EPSTONE TAXI RANK TURN RIGHT INTO MANDELA DRIVE, F IARDING, LEFT INTO N2 PASS KOKSTAD, PASS MT AYLIFF, (TATA TAXI RANK. ED TAXI RANK IN UMTATA TURN LEFT INTO MADEIRA STREE	QUMBU, " ET TURN "ON, BOI	TSOLO, MT FRERE PROCEED TO UMTATA INTO MADEIRA STREET RIGHT INTO N2 PROCEED ALONG N2 PASS MOUNT FRERE, BOYI AND PROCEED, TURN LETT INTO MANDELA DRIVE, PROCEED
12.3	FORWARD ROU FROM APPROVI INTO REYNOLD INTO N2 PROCE VOSLOORUS, P RETURN: FROM APPROVI N3 AND TURN R TURN RIGHT IN	ED TAXI RANK IN PORT SHEPSTONE PROCEED ALONG RYD S STREET, TURN LEFT INTO CONNOR STREET TURN RIGH ED AND TURN LEFT INTO R603, PROCEED AND TURN RIGH ROCEED INTO HARROW ROAD, ANDERSON STREET TO WA ED TAXI RANK IN WANDERERS STREET TAXI RANK IN JOHAI IGHT INTO R603 TO UMBUMBULU TURN RIGHT INTO N2, PR	INTO AII T INTO N NDERER NNESBU OCCED / T INTO F	IS STREET INTO TAXI RANK IN JOHANNESBURG. RG PROCEED TO N3, PROCEED TO PIETERMARITZBURG ALONG ALONG AND TURN LEFT INTO R102 PASS HIBBERDENE, PROCEED REYNOLDS STREET LEFT INTO DENIS SHEPSTONE STREET RIGHT
12.4	KZPRERC28081 FORWARD ROU FORWARD ROU TURN RIGHT IN' PROCEED AND TURN RIGHT IN' RETURN: FROM APPROVI SOUTH PROCEE CONNOR STREI	53 - PORT SHEPSTONE TO UMZINTO TE: D TAXI RANK IN PORT SHEPSTONE PROCEED ALONG RYD TO WOOLY STREET AND TURN LEFT INTO CONNOR STREET TURN RIGHT INTO N2 NORTH PROCEED AND TURN LEFT IS TO APPROVED TAXI RANK AT UMZINTO. ED TAXI RANK INTO UMZINTO TURN LEFT INTO UMZINTO M/ ED AND PASS EFAFA, MTHWALUME, HIBBERDENE, PROCEE	ER STRE AND TU EZELA R NN ROAI D ALONO	EET TURN LEFT INTO DENIS SHEPSTONE STREET, PROCEED AND JRN RIGHT INTO AIKEN STREET, PROCEED TURN LEFT INTO R102, OAD, PROCEED ALONG, PASS EMALANGENI, PROCEED STRAIGHT D, PROCEED ALONG INTO SEZELA ROAD, TURN RIGHT INTO N2 3 R102 TURN RIGHT INTO AIKEN STREET AND TURN LEFT INTO HEPSTONE STREET TURN RIGHT INTO RYDER STREET STRAIGHT
12.5	FORWARD: FROM APPROVI QUALTY STREE AT BHUKUZINIF HOSPITAL PRO RETURN: FROM APPROVI PROCEED AND LEFT INTO R62C N2, PROCEED, AND TURN LEFT	ET, PROCEED TURN RIGHT INTO OSCAR NERO STREET AND ROCEED AND APSS AT NHLEZI, FLAGSTAFF, PLANGWENI, I CEED, TURN LEFT INTO APPROVED TAXI RANK LUSIKISIKI. ED TAXI RANK LUSIKISIKI TURN LEFT INTO R61 NO PICK UP PASS AT REBOUDT, LUKHOLO, PELEPELE, SEAVIEW, PORT , PASS MARGATE, PASS SHELLY BEACH TURN LEFT INTO R	ON THE EDWAR 103 IZO QUALITY HEPSTC	SHT INTO NELSON MANDELA DRIVE, PROCEED TURN LEFT INTO EFT N2, PROCEED ALONG R61 NO PICK UP ON THE ROAD, PASS , MAGWAMBU, PHAMATHOU, THANDATHO, SAINT ELIZABETH ROAD, PROCEED ALONG R61 NO PICK UP AT FLAGSTAFF, BIZANA, D, TONGASI, SOUTH BROOM TURN RIGHT INTO ALFODAVE TURN ISHA ROAD TURN RIGHT INTO R61 PROCEED AND TURN LEFT INTO STREET, TURN RIGHT INTO NELSON MANDELA DRIVE, PROCEED INE AND OFF-LOAD.
12.6	FORWARD: FROM APPROVI QUALITY STREE TURN LEFT INTO REDOUBT, PELE RETURN: FROM APPROVI RANK LEFT INTO	ET AND RIGHT INTO NELSON MANDELA DRIVE, PROCEED TU D N2, PROCEED AND TURN RIGHT INTO R61 NO PICK UP OF EPELE, PROCEED ALONG R61 AND LEFT INTO APPROVED T ED TAXI RANK BIZANA INTO R61 PROCEED ALONG R61 NO F	JRN LEF PASSEN AXI RAN PICKING ND TURN	UP PASSENGERS BEFORE REACHING PORT SHEPSTONE TAXI I LEFT INTO QUALITY STREET, PROCEED TURN RIGHT INTO

 Image: Note of the system o

	transport Department: Transport Province of KwaZulu-Natal		GAZETTE LGKZNG46-2023-FEB REGION: ALL
1)	Application Number: APP0150508	2)	Gazette Number: LGKZNG46-2023-FEB
3)	Applicant: PP DLAMINI ID NO. 7801045294083 Association: ZAMOKUHLE TAXI ASSSOCIATION (PORT SHEPS)	4)	Applicant Address: P O BOX 1663 MANABA BEACH
5)	Existing Licence Holder: NOT APPLICABLE ID NO. NOT APPLICABLE	6)	4276 Existing Licence Holder Address: NOT APPLICABLE
7)	Type of application: NEW OPERATING LICENCE	8)	Operating Licence Number: NOTAVAILABLE
9)	Vehicle Type: MINIBUS	10)	1 X 15 (SEATED) + 0 (STANDING)
11)	Region: UGU-OGWINI		
12.1	K2PRERC2808006 - PORT SHEPSTONE TO DURBAN FORWARD ROUTE: FROM APPROVED TAXI RANK PORT SHEPSTONE PROCEED ALONG RY INTO REYNOLDS STREET PROCCED AND TURN LEFT INTO CONNER S PROCEED ALONG R102 AFTER MHLUNGWA BRIDGE TURN RIGHT TO J AMANZIMTOTI AND TURN LEFT INTO M4, PROCEED ALONG N2 AND TU AT ISIPINGO, REUNION, MEGA CITY, WEMA AND PROCEED ALONG ANI ALONG M4 AND CROSS SMITH (ANTON LEMBEDE STREET), CROSS WE RANK 61A ON BROOK STREET OFF-LOAD PASSENGERS. RETURN ROUTE: FROM APPROVED TAXI RANK 61A BROOK STREET PROCEED AND JOII STREET AND TURN RIGHT INTO SMITH STREET (ANTON LEMBEDE) PR ALONG N2 PASS UMTHWALUME, PROCED TURN LEFT INTO R102, PR STREET LEFT INTO CONNOR STREET AND TURN LEFT INTO R102, PR STREET, PROCEED TO APPROVED TAXI RANK PORT SHEPSTONE. NC	TREET, PROC IOIN N2, PROC IRN LEFT INTC F TURN RIGHT EST STREET (N WEST STREET COCEED TURN IOCEED PASS D STREET TU	EED AND TURN RIGHT INTO AIKEN STREET JOIN R102 NORTH, EED ALONG AND PASS SCOTTBURGH, PASS UMKOMAAS, PASS M4 OR TURN LEFT INTO JOINER ROAD, PROCEED AND OFF-LOAD I NTO HIMALAYA ROAD AND TURN LEFT JOIN M4 PROCEED DR PIXLEY KASEME) AND JOIN BROOK STREET, PROCEED TO ET (DR PIXLEY KASEME) AND PROCEED TURN RIGHT INTO BROAD LEFT TO M4 SOUTH PROCEED AND JOIN N2 SOUTH, PROCEED HIBBERDENE PROCEED ALONG R102 TURN RIGHT INTO AIKEN RN LEFT INTO DENIS SHEPSTONE TURN RIGHT INTO AIKEN
12.2	KZPRERC2808055 - PORT SHEPSTONE TO UMTATA FORWARD ROUTE: FROM PORT SHEPSTONE TAXI RANK TURN RIGHT INTO MANDELA DRI IZINGOLWENI, HARDING, LEFT INTO N2 PASS KOKSTAD, PASS MT AYL RIGHT INTO UMTATA TAXI RANK. RETURN: FROM APPROVED TAXI RANK IN UMTATA TURN LEFT INTO MADEIRA S TSOLO, QUMBU, MT AYLIFF, KOKSTAD, HARDING, IZINGOLWENI, MUR AND TURN LEFT INTO RYDER STREET INTO APPROVED TAXI RANK IN	IFF, QUMBU, 1 STREET TURN CHISTON, BOE	ISOLO, MT FRERE PROCEED TO UMTATA INTO MADEIRA STREET RIGHT INTO N2 PROCEED ALONG N2 PASS MOUNT FRERE, BOYI AND PROCEED, TURN LETT INTO MANDELA DRIVE, PROCEED
12.3	KZPRERC2808104 - PORT SHEPSTONE TO JOHANNESBURG FORWARD ROUTE: FROM APPROVED TAXI RANK IN PORT SHEPSTONE PROCEED ALONG INTO REYNOLDS STREET, TURN LEFT INTO CONNOR STREET TURN R INTO N2 PROCEED AND TURN LEFT INTO R603, PROCEED AND TURN I VOSLOORUS, PROCEED INTO HARROW ROAD, ANDERSON STREET TO RETURN: FROM APPROVED TAXI RANK IN WANDERERS STREET TAXI RANK IN J N3 AND TURN RIGHT INTO R603 TO UMBUMBULU TURN RIGHT INTO N: TURN RIGHT INTO AIKEN STREET TURN LEFT INTO CONNOR STREET I INTO RYDER STREET PROCEED TO APPROVED TAXI RANK IN PORT SI	LIGHT INTO AI RIGHT INTO N O WANDERER JOHANNESBUI 2, PROCCED A RIGHT INTO R	XEN STREET, TURN LEFT INTO R102 PROCEED AND TURN RIGHT 3, PROCEED PASS MONTROSE GARAGE, PROCEED PASS S STREET INTO TAXI RANK IN JOHANNESBURG. RG PROCEED TO N3, PROCEED TO PIETERMARITZBURG ALONG LONG AND TURN LEFT INTO R102 PASS HIBBERDENE, PROCEED EVNOLDS STREET LEFT INTO DENIS SHEPSTONE STREET RIGHT
12.4	KZPRERC2808153 - PORT SHEPSTONE TO UMZINTO FORWARD ROUTE: FROM APPROVED TAXI RANK IN PORT SHEPSTONE PROCEED ALONG TURN RIGHT INTO WOOLY STREET AND TURN LEFT INTO CONNOR ST PROCEED AND TURN RIGHT INTO N2 NORTH PROCEED AND TURN LEFT TURN RIGHT INTO APPROVED TAXI RANK AT UMZINTO. RETURN: FROM APPROVED TAXI RANK INTO UMZINTO TURN LEFT INTO UMZINT SOUTH PROCEED AND PASS EFAFA, MTHWALUME, HIBBERDENE, PRO CONNOR STREET AND TURN RIGHT INTO WOOLY STREET AND LEFT I INTO APPROVED TAXI RANK IN PORT SHEPSTONE AND OFF-LOAD.	REET AND TU FT ISEZELA R TO MAIN ROAE DCEED ALONG	RN RIGHT INTO AIKEN STREET, PROCEED TURN LEFT INTO R102, DAD, PROCEED ALONG, PASS EMALANGENI, PROCEED STRAIGHT D, PROCEED ALONG INTO SEZELA ROAD, TURN RIGHT INTO N2 S R102 TURN RIGHT INTO AIKEN STREET AND TURN LEFT INTO
12.5	KZPRERC2808202 - PORT SHEPSTONE TO LUSIKISIKI (NEW) FORWARD: FROM APPROVED TAXI RANK PORT SHEPSTONE ALONG RYDER STRE QUALITY STREET, PROCEED TURN RIGHT INTO OSCAR NERO STREET AT BHUKUZINI PROCEED AND APSS AT NHLEZI, FLAGSTAFF, PLANGW HOSPITAL PROCEED, TURN LEFT INTO APPROVED TAXI RANK LUSIKIS RETURN: FROM APPROVED TAXI RANK LUSIKISIKI TURN LEFT INTO R61 NO PICI PROCEED AND PASS AT REBOUDT, LUKHOLO, PELEPELE, SEAVIEW, F LEFT INTO R620, PASS MARGATE, PASS SHELLY BEACH TURN LEFT INTO N2, PROCEED, TURN RIGHT INTO OSCAR NERO STREET TURN LEFT IN AND TURN LEFT INTO RYDER STREET TIOR APPROVED TAXI RANK PC CONDITION: THERE IS NO PICK UP IN MARGATE ON ROUTE FROM LUS	f and turn L (Eni, Nkonzo Siki. K UP on the Port Edwari Nto R103 Izot Nto Quality Drt Shepsto	EFT N2, PROCEED ALONG R61 NO PICK UP ON THE ROAD, PASS MAGWAMBU, PHAMATHOU, THANDATHO, SAINT ELIZABETH ROAD, PROCEED ALONG R61 NO PICK UP AT FLAGSTAFF, BIZANA, D, TONGASI, SOUTH BROOM TURN RIGHT INTO ALFODAVE TURN SHA ROAD TURN RIGHT INTO R61 PROCEED AND TURN LEFT INTO STREET, TURN RIGHT INTO NELSON MANDELA DRIVE, PROCEED
12.6	KZPRERC2808251 - PORT SHEPSTONE TO BIZANA (NEW) FORWARD: FROM APPROVED TAXI RANK PORT SHEPSTONE INTO RYDER STREE' QUALITY STREET AND RIGHT INTO NELSON MANDELA DRIVE, PROCEI TURN LEFT INTO N2, PROCEED AND TURN RIGHT INTO R61 NO PICK U REDOUBT, PELEPELE, PROCEED ALONG R61 AND LEFT INTO APPROV RETURN: FROM APPROVED TAXI RANK BIZANA INTO R61 PROCEED ALONG R61 RANK LEFT INTO N2 PROCEED TURN RIGHT INTO OSCAR NERO STREI NELSON MANDELA DRIVE AND TURN LEFT INTO RYDER STREET AND	ED TURN LEF IP OF PASSEN (ED TAXI RANH NO PICKING ET AND TURN	I INTO QUALITY STREET AND RIGHT INTO OSCAR NERO STREET, GERS ON THE ROUTE, PROCEED ALONG R61 PASS SEA VIEW, (IN BIZANA AND OFF-LOAD. JP PASSENGERS BEFORE REACHING PORT SHEPSTONE TAXI LEFT INTO QUALITY STREET, PROCEED TURN RIGHT INTO

 Image: Note of the system o

	De Tra	ransport partment: ansport ovince of KwaZulu-Natal		GAZETTE LGKZNG46-2023-FEB REGION: ALL
1)	Application Number:	: APP0150243	2)	Gazette Number: LGKZNG46-2023-FEB
3)	Applicant: IV DOORS ID NO. 711023505708 Association: NOT AV	30	4)	Applicant Address: 3 KISSOON RD OTTAWA 4345
5)	Existing Licence Hol ID NO. NOT APPLICA	Ider: NOT APPLICABLE \BLE	6)	Existing Licence Holder Address: NOT APPLICABLE
7)	Type of application:	NEW OPERATING LICENCE	8)	Operating Licence Number: NOTAVAILABLE
9)	Vehicle Type: OTHE	2	10)	1 X 6 (SEATED) + 0 (STANDING)
11)	Region: ETHEKWEN	I AND ILEMBE		
12.1	3 KISSOON ROAD, OT STARTING @ 6:30 AM RIVER, I CROSS THE ALONG TOTTENHAM RIGHT ON NEPTUNE SAME ROUTE TILL IF MAHARAJ ROAD AND 7:00 AM - SECOND TF I PROCCED TO 3 KISS VERULAM THEN I TUI	R102 GOPALALL HURBANS ROAD INTERSECTION TRA ROAD THEN I TURN LEFT INTO RIET ROAD, I ARRIVE / ROAD AND THEN STOP ON THE SIDE AT 100 NEPTUNI EACH OLD LVLAIN ROAD, OTTAWA I THEN TURN RIGH PROCEED TILL I REACH JUGHROO PRIMARY SCHOO RIP SOON ROAD WHERE I PICK UP STUDENT 8 - STUDENT 8N RIGHT INTO GREENWOOD CLOSE, I THEN PICK UP	VELLING AT THE IN E ROAD, I IT ON OL L STUDEN 13, I THE STUDEN	N PROCEED ALONG OLD MAIN ROAD, OTTAWA TOWARDS T 14 , I THEN TURN LEFT INTO COVENT GARDENS AND PICK UP
	STUDENT 15, I THEN TOWARDS VERULAM TILL YOU REACH VEF I THEN PROCEED ON JOURNEY AT 2:00PM RESPECTIVE PICK UF	JOIN OLD MAIN ROAD, OTTAWA AND TRAVEL TOWAR , JABU NGCOBO ROAD BECOMES IRELAND STREET W RULAM SECONDARY SCHOOL, STUDENTS 8-15 ARE DF A RETURN TRIP TO 3 KISSOON ROAD , OTTAWA WHE AND PROCEED TO JUGHROO PRIMARY SCHOOL WHE	DS VERUI /HILE ON ROPPED (RE MY VI RE I PICH	LAM THEN TURN LEFT INTO JABU NGCOBO ROAD AND PROCEED LRELAND STREET, TURN LEFT INTO MOSS STREET AND TRAVEL

		transport Department: Transport Province of KwaZulu-Natal		GAZETTE LGKZNG46-2023-FEB REGION: ALL	
1)	Application Nur	nber: APP0150512	2)	Gazette Number: LGKZNG46-2023-FEB	
	Applicant: DW F ID NO. 65022056 Association: BE		4)	Applicant Address: P.O BOX 60 SHELLY BEACH 4260	
	Existing Licence ID NO. 41022502	e Holder: NV KHUZWAYO 265089	6)	Existing Licence Holder Address: PRIVATE BAG X727 PORT SHEPSTONE 4240	
	Type of applicat	tion: DECEASED TRANSFER AND NEW OPERATING	8)	Operating Licence Number: LGKZN1003000523	
9)	Vehicle Type: M	IINIBUS	10)	1 X 15 (SEATED) + 0 (STANDING)	
11)	Region: UGU-O	GWINI			
12.1	22067A22067A0	0052420 - MAHLOMENYAMA TO PORT SHEPSTONE			
	FROM APPROVED TAXI RANK IN MAHLOMENYAMA INTO A2384 INTO, P68/2, INTO P3-1, INTO APPROVED TAXI RANK IN PORT SHEPSTONE. OFFLOAD, LOAD AND RETURN ALONG THE FORWARD ROUTE IN REVERSE.				
12.2	22067A22067A00	0052421 - NQCAZOLO TO PORT SHEPSTONE			
	APPROVED TAXI RANK IN NQCAZOLO PROCEED ALONG D933 ROAD A2338 ROAD, INTO D923 AT THE T-JUNCTION TURN LEFT INTO P68/1, PROCEED ALONG P68/1 INTO P68/2, INTO P3-1, INTO APPROVED TAXI RANK TAXI RANK IN PORT SHEPSTONE. OFFLOAD, LOAD AND RETURN ALONG FORWARD ROUTE IN REVERSE.				
12.3	22067A22067A00	0052422 - EMABHELENI TO PORT SHEPSTONE			
	FROM APPROVED TAX RANK IN EMABHELENI PROCEED ALONG D923, INTO D1115, INTO A2340 AND AT THE T-JUNCTION, TURN LEFT INTO P68/1, INTO P68/2, INTO P3-1, INTO APPROVED TAXI RANK IN PORT SHEPSTONE. OFFLOAD, LOAD AND RETURN ALONG FORWARD ROUTE IN REVERSE.				
12.4	2206LS22067A10	0052412 - ST WILLIAMS TO PORT SHEPSTONE			
	FROM APPROVED TAXI RANK IN ST WILLIAM TURN INTO D924, AND PROCEED INTO D923. PROCEED ALONG D923 INTO P68/1. PROCEED ALONG P68/1 INTO P68/2, INTO P3-1, INTO APPROVED TAXI RANK IN PORT SHEPSTONE. OFFLOAD, LOAD AND RETURN ALONG THE FORWARD ROUTE IN REVERSE				
12.5	22067A22067A00	0052413 - ST FAITHS TO PORT SHEPSTONE			
	PORT SHEPSTC	NE. OFFLOAD, LOAD AND RETURN ALONG THE FORWARD		CEED ALONG P68/2, INTO P3-1, INTO APPROVED TAXI RANK IN N REVERSE.	
12.6	22067A22067A00	0052414 - ENQANQALA TO PORT SHEPSTONE			
	ALONG P68/1, IN	ED TAXI RANK IN ENQANQALA TURN INTO D921, PROCEED A JTO P68/2. PROCEED ALONG P68/2, INTO P3-1 INTO APPROV RWARD ROUTE IN REVERSE.	LONG E	1921 AND AT THE T-JUNCTION, TURN RIGHT INTO P68/1. PROCEED RANK IN PORT SHEPSTONE. OFFLOAD, LOAD AND RETURN	
12.7	22067A22067A00	0052415 - EMVUZANA TO PORT SHEPSTONE			
	INTO P68/2. PR			RIGHT INTO D1115 OR INTO D945 AND / OR PROCEED WITH D1115, IK IN PORT SHEPSTONE. OFFLOAD, LOAD AND RETURN ALONG	
12.8	22067A22067A00	0052418 - NYAMANDE TO PORT SHEPSTONE			
	JUNCTION TURI	ED TAXI RANK IN NYAMANDE INTO D859, AT THE T-JUNCTIOI N RIGHT INTO P68/2, PROCEED ALONG P68/2, INTO P3-1 INTO & FORWARD ROUTE IN REVERSE.	N TURN D APPRO	INTO A2899. PROCEED ALONG A2899 INTO A2900 AND AT THE T- DVED TAX RANK IN PORT SHEPSTONE. OFFLOAD, LOAD AND	
12.9	22067A22067A00	0052419 - ST. FAITHS MISSION TO PORT SHEPSTONE			
		ED TAXI RANK IN ST. FAITHS MISSION TURN RIGHT INTO D92 D TAXI RANK IN PORT SHEPSTONE. OFFLOAD, LOAD AND R		A2337, INTO A2337, INTO D1054, INTO A2331, INTO P68/2 INTO P3-1 ALONG THE FORWARD ROUTE IN REVERSE.	
12.10	22067A22067A0	0052423 - MAWULENI TO PORT SHEPSTONE			
	THE T-JUNCTIO	NI TO PORT SHEPSTONE: FROM APPROVED TAXI RANK IN N N, TURN RIGHT INTO P68/1, INTO P68/2. PROCEED ALONG P D AND RETURN ALONG FORWARD ROUTE IN REVERSE.	1AWULE 968/2 INT	NI, INTO D859. PROCEED ALONG D859 AND PASS DWESHULU, AT O P3-1, INTO APPROVED TAXI RANK IN PORT SHEPSTONE.	
12.11	2206F12206LS10	0119263 - GUBHUZA TO DURBAN.			
	WITH N2 (TOLL		EEWAY)	ITS JUNCTION WITH P68/1 BECOMING P68/2 TO ITS JUNCTION LEFT TO MOORE ROAD OFF RAMP, ALONG MOORE ROAD RIGHT INA LANE AND RETURN.	
		ESTRICTEDE FROM SETTING DOWN ON THE OUTWARD JOL		RECEIVING THE UMTENTWENI INTERSECTION UNTIL REACHING FTER LEAVING DURBAN UNTIL PASSING UMTETWENI	

		transport Department: Transport Province of KwaZulu-Natal		GAZETTE LGKZNG46-2023-FEB REGION: ALL
1)	Application Nur	nber: APP0150530	2)	Gazette Number: LGKZNG46-2023-FEB
3)	Applicant: PR S ID NO. 49020906 Association: KL		4)	Applicant Address: PO BOX 948 EZAKHENI 3381
5)	Existing Licence ID NO. NOT APP	B Holder: NOT APPLICABLE PLICABLE	6)	Existing Licence Holder Address: NOT APPLICABLE
7)	Type of applicat	ion: NEW OPERATING LICENCE	8)	Operating Licence Number: NOTAVAILABLE
9)	Vehicle Type: M	INIBUS	10)	1 X 15 (SEATED) + 0 (STANDING)
11)	Region: UTHUK	ELA		
12.1	INBOUND. FROM APPROVE P333 ROAD, TUF ROAD, TURN LE STREET, TURN I STREET TURN L TURN RIGHT INT OUTBOUND. FROM ILLING RC TURN LEFT INTO	RN RIGHT INTO PIETERS ROAD, TURN LEFT TO HEL FT INTO NEWCASTLE ROAD AND TURN LEFT INTO LEFT INTO CRAWSHAW ROAD INTO LYELL STREET EFT INTO MURCHISON STREET OFF LOAD ALONG I TO LYELL STREET TAXI RANK.	PMEKAAR ROAD THOMPSON ROA TURN LEFT INTC MURCHISON ANE T, TURN RIGHT IN	ET TURN RIGHT INTO MOSES MABIDA STREET, TURN LEFT INTO , DANSKRAAL LOAD AND OFFLOAD, PROCEED TO HELPMEKAAR D, ILLING ROAD LOAD AND OFF LOAD, TURN RIGHT INTO ALFRED D LYELL STREET, ALTERNATIVELY, PROCEED ALONG ALFRED D TURN LEFT INTO KING STEED AND LEFT INTO LYELL STREET AND NTO NEWCASTLE ROAD N11, TURN LEFT INTO DRIEFONTEIN ROAD, HT INTO ESIDAKENI BURFORD TAXI RANK.

		transport Department: Transport Province of KwaZulu-Natal		GAZETTE LGKZNG46-2023-FEB REGION: ALL
1)	Application Nun	iber: APP0150531	2)	Gazette Number: LGKZNG46-2023-FEB
3)	Applicant: MP H ID NO. 72112655 Association: KL		4)	Applicant Address: 1842 TSAKANE STEADVILLE 3372
5)	Existing Licence ID NO. NOT APF	Holder: NOT APPLICABLE LICABLE	6)	Existing Licence Holder Address: NOT APPLICABLE
7)	Type of applicat	ion: NEW OPERATING LICENCE	8)	Operating Licence Number: NOTAVAILABLE
9)	Vehicle Type: M	NIBUS	10)	1 X 15 (SEATED) + 0 (STANDING)
11)	Region: UTHUK	ELA		
12.1	INBOUND FROM TSAKANE LEFT INTO ILLIN TAXI RANK. ALTERNATIVELY RANK. OUTBOUND FROM TSAKANE INDUSTRIAL ARI ALTERNATIVELY	G ROAD, OFFLOAD AND LOAD AND TURN INTO ALFRED , FROM ALFRED STREET TURN LEFT INTO MURCHISON TAXI RANK COMMUNITY HALL, TURN LEFT INTO TSAKAI EA IN PIETERS, TURN LEFT INTO BLUE STREET, TURN RI	ANE ROAD T STREET, TU STREET, TU NE ROAD, T GHT INTO F	TURN RIGHT INTO MADIBA ROAD INTO CEMETRY ROAD, TURN IRN LEFT INTO CRAWSHAW ROAD AND TURN INTO LYLL STREET JRN LEFT INTO KING STREET TURN INTO LYELL STREET TAXI URN LEFT INTO PIETERS, TURN LEFT INTO WESTERN GATE PIETERS TAXI RANK. NTO PIETERS INDISTRIAL AREAS IN PIETERS, TURN LEFT INTO

		transport Department: Transport Province of KwaZulu-Natal		GAZETTE LGKZNG46-2023-FEB REGION: ALL
1)	Application Nun	nber: APP0150536	2)	Gazette Number: LGKZNG46-2023-FEB
3)	Applicant: GP K ID NO. 56040852 Association: KL		4)	Applicant Address: PO. BOX 932 LADYSMITH 3370
5)	Existing Licence ID NO. NOT APP	e Holder: NOT APPLICABLE PLICABLE	6)	Existing Licence Holder Address: NOT APPLICABLE
7)	Type of applicat	tion: NEW OPERATING LICENCE	8)	Operating Licence Number: NOTAVAILABLE
9)	Vehicle Type: M	INIBUS	10)	1 X 15 (SEATED) + 0 (STANDING)
11)	Region: UTHUK	ELA		
12.1	INBOUND. FROM APPROVE P333 ROAD, TUF ROAD, TURN LE STREET, TURN I STREET TURN L TURN RIGHT INT OUTBOUND. FROM ILLING RC TURN LEFT INTC	RN RIGHT INTO PIETERS ROAD, TURN LEFT TO HEL FT INTO NEWCASTLE ROAD AND TURN LEFT INTO LEFT INTO CRAWSHAW ROAD INTO LYELL STREET EFT INTO MURCHISON STREET OFF LOAD ALONG TO LYELL STREET TAXI RANK.	PMEKAAR ROAD THOMPSON ROA TURN LEFT INTO MURCHISON AND T, TURN RIGHT IN	ET TURN RIGHT INTO MOSES MABIDA STREET, TURN LEFT INTO , DANSKRAAL LOAD AND OFFLOAD, PROCEED TO HELPMEKAAR D, ILLING ROAD LOAD AND OFF LOAD, TURN RIGHT INTO ALFRED D LYELL STREET, ALTERNATIVELY, PROCEED ALONG ALFRED D TURN LEFT INTO KING STEED AND LEFT INTO LYELL STREET AND NTO NEWCASTLE ROAD N11, TURN LEFT INTO DRIEFONTEIN ROAD, GHT INTO ESIDAKENI BURFORD TAXI RANK.

		transport Department: Transport Province of KwaZulu-Natal		GAZETTE LGKZNG46-2023-FEB REGION: ALL			
1)	Application Nun	nber: APP0150537	2)	Gazette Number: LGKZNG46-2023-FEB			
3)	Applicant: MW SOKHELA ID NO. 7510125377086 Association: TUGELA FERRY TAXI ASSOCIATION		4)	Applicant Address: P.O BOX 141 TUGELA FERRY 3010			
5)	Existing Licence Holder: NOT APPLICABLE ID NO. NOT APPLICABLE		6)	Existing Licence Holder Address: NOT APPLICABLE			
7)	Type of applicat	ion: NEW OPERATING LICENCE	8)	Operating Licence Number: NOTAVAILABLE			
9)	Vehicle Type: M	INIBUS	10)	1 X 15 (SEATED) + 0 (STANDING)			
11)	Region: UMZINY	/ATHI					
12.1	196RCN8500T620 - FROM TUGELA FERRY TAXI RANK, TURN LEFT WITH R33 TO KWA-KOPI, THEN KWAKOPI TURN RIGHT WITH P128 PASS MBANGWENI, OPHATE, OPHATE, THEN TURN LEFT WITH P73 TO R74, THEN TURN RIGHT WITH R74 STRAIGHT TO RETIEF STREET, THEN TURN LEFT WITH RETIEF, TURN LEFT WITH BELL STREET, TURN RIGHT WITH VOORTREKKER STREET TO WEENEN TAXI RANK DROP OFF AND RETURN BACK WITH PASSENGERS USING THE SAME ROUTE.						
12.2	196RCN8500T636 - FROM TUGELA FERRY TAXI RANK TURN LEFT INTO R33, FOLLOW R33 PASS CWAKA, PASS POMEROY, PASS HELPMEKAAR POLICE STATION, CARRY ON WITH R33 TO WILSON STREET TILL SECOND ROBOTS, TURN LEFT INTO WILSON STREET, TURN WITH VICTORIA STREET, THEN TURN LEFT TO DUNDEE TAXI RANK, DROP OFF AND PICK UP AND RETURN BACK WITH PASSENGERS USING THE SAME ROUTE.						
12.3	196RCN8500T644 - FROM TUGELA FERRY TAXI RANK TURN LEFT INTO R33, FOLLOW R33, TURN RIGHT INTO P1272 PASS SIVIVANENI PICK AND DROP, PASS MANDLENI, PICK UP AND DROP PASS KWAPARAFFINI STRAIGHT TO MANDLENI DROP OFF AND PICK UP AND RETURN USING THE SAME ROUTE						
12.4	196RCN8500T660 - FROM TUGELA FERRY TAXI RANK TURN RIGHT INTO R33 PASS HOSPITAL, PASS NGIDI PICK UP AND DROP OFF PASS CWAKA THEN TURN LEFT WITH P281, PASS GUNJANA PICK AND DROP AT MILWENI AREA OR MZWENI AND RETURN WITH THE PASSENGERS USING THE SAME ROUTE						
12.5	2202C722068T10052777 - TUGELA FERRY TO PIETERMARITZBURG FROM APPROVED TAXI RANK IN TUGELA FERRY INTO R33 PASS GREYTOWN, PASS NEW HANOVER INTO OLD GREYTOWN ROAD INTO PIETERMARITZBURG TAXI RANK, RETURN ALONG FORWARD ROUTE IN REVERSE.						
12.6	2202DH1205GJ10052783 - TUGELA FERRY TO JOHANNESBURG: FROM APPROVED RANK IN TUGELA FERRY PASS POMEROY,DUNDEE PASS NEW CASTLE PASS VOLKSRUST,STANDERTON PASS BALFOUR INTO HEIDELBURG INTO N3 PROCEED TO JOHANNESBURG TAXI RANK OFFLOAD, LOAD AND RETURN ALONG THE FORWARD ROUTE IN RESERVE.						
12.7	2202DH2202C710052780 - TUGELA FERRY TO GREYTOWN FROM APPROVED TAXI RANK IN TUGELA FERRY INTO R33 ROADS, PASS KEATES DRIFT - INTO GREYTOWN TAXI RANK RETURN ALONG THE SAME ROUTE.						
12.8		2202DH2202DH00052781 - TUGELA FERRY TO POMEROY FROM APPROVED TAXI RANK IN TUGELA FERRY INTO R33 AND PROCEED TO POMEROY TAXI RANK, RETURN ALONG THE SAME ROUTE.					
12.9	FROM APPROVE	2202DH2206LS10052782 - TUGELA FERRY TO DURBAN FROM APPROVED TAXI RANK IN TUGELA FERRY INTO R33 PASS GREYTOWN PASS NEW HANOVER INTO OLD GREYTOWN ROAD INTO N3 DROP OFF PASSENGERS ONLY AT PINETOWN M13, BACK INTO N3 INTO ALICE STREET DROP AND LOAD PASSENGERS, RETURN ALONG THE FORWARD ROUTE IN RESERVE.					

		transport Department: Transport Province of KwaZulu-Natal		GAZETTE LGKZNG46-2023-FEB REGION: ALL		
1)	Application Num	ber: APP0150539	2)	Gazette Number: LGKZNG46-2023-FEB		
3)	Applicant: MW SOKHELA ID NO. 7510125377086 Association: TUGELA FERRY TAXI ASSOCIATION		4)	Applicant Address: P.O BOX 141 TUGELA FERRY 3010		
5)	Existing Licence Holder: NOT APPLICABLE ID NO. NOT APPLICABLE			Existing Licence Holder Address: NOT APPLICABLE		
7)	Type of application: NEW OPERATING LICENCE		8)	Operating Licence Number: NOTAVAILABLE		
9)	Vehicle Type: M	INIBUS	10)	1 X 15 (SEATED) + 0 (STANDING)		
11)	Region: UMZINYATHI					
12.1	196RCN8500T620 - FROM TUGELA FERRY TAXI RANK, TURN LEFT WITH R33 TO KWA-KOPI, THEN KWAKOPI TURN RIGHT WITH P128 PASS MBANGWENI, OPHATE, OPHATE, THEN TURN LEFT WITH P73 TO R74, THEN TURN RIGHT WITH R74 STRAIGHT TO RETIEF STREET, THEN TURN LEFT WITH RETIEF, TURN LEFT WITH BELL STREET, TURN RIGHT WITH VOORTREKKER STREET TO WEENEN TAXI RANK DROP OFF AND RETURN BACK WITH PASSENGERS USING THE SAME ROUTE.					
12.2	196RCN8500T636 - FROM TUGELA FERRY TAXI RANK TURN LEFT INTO R33, FOLLOW R33 PASS CWAKA, PASS POMEROY, PASS HELPMEKAAR POLICE STATION, CARRY ON WITH R33 TO WILSON STREET TILL SECOND ROBOTS, TURN LEFT INTO WILSON STREET, TURN WITH VICTORIA STREET, THEN TURN LEFT TO DUNDEE TAXI RANK, DROP OFF AND PICK UP AND RETURN BACK WITH PASSENGERS USING THE SAME ROUTE.					
12.3	196RCN8500T644 - FROM TUGELA FERRY TAXI RANK TURN LEFT INTO R33, FOLLOW R33, TURN RIGHT INTO P1272 PASS SIVIVANENI PICK AND DROP, PASS MANDLENI, PICK UP AND DROP PASS KWAPARAFFINI STRAIGHT TO MANDLENI DROP OFF AND PICK UP AND RETURN USING THE SAME ROUTE					
12.4	196RCN8500T660 - FROM TUGELA FERRY TAXI RANK TURN RIGHT INTO R33 PASS HOSPITAL, PASS NGIDI PICK UP AND DROP OFF PASS CWAKA THEN TURN LEFT WITH P281, PASS GUNJANA PICK AND DROP AT MILWENI AREA OR MZWENI AND RETURN WITH THE PASSENGERS USING THE SAME ROUTE					
12.5	2202C722068T10052777 - TUGELA FERRY TO PIETERMARITZBURG FROM APPROVED TAXI RANK IN TUGELA FERRY INTO R33 PASS GREYTOWN, PASS NEW HANOVER INTO OLD GREYTOWN ROAD INTO PIETERMARITZBURG TAXI RANK, RETURN ALONG FORWARD ROUTE IN REVERSE.					
12.6	2202DH1205GJ10052783 - TUGELA FERRY TO JOHANNESBURG: FROM APPROVED RANK IN TUGELA FERRY PASS POMEROY,DUNDEE PASS NEW CASTLE PASS VOLKSRUST,STANDERTON PASS BALFOUR INTO HEIDELBURG INTO N3 PROCEED TO JOHANNESBURG TAXI RANK OFFLOAD, LOAD AND RETURN ALONG THE FORWARD ROUTE IN RESERVE.					
12.7	2202DH2202C710052780 - TUGELA FERRY TO GREYTOWN FROM APPROVED TAXI RANK IN TUGELA FERRY INTO R33 ROADS, PASS KEATES DRIFT - INTO GREYTOWN TAXI RANK RETURN ALONG THE SAME ROUTE.					
12.8	2202DH2202DH00052781 - TUGELA FERRY TO POMEROY FROM APPROVED TAXI RANK IN TUGELA FERRY INTO R33 AND PROCEED TO POMEROY TAXI RANK, RETURN ALONG THE SAME ROUTE.					
12.9	2202DH2206LS10052782 - TUGELA FERRY TO DURBAN FROM APPROVED TAXI RANK IN TUGELA FERRY INTO R33 PASS GREYTOWN PASS NEW HANOVER INTO OLD GREYTOWN ROAD INTO N3 DROP OFF PASSENGERS ONLY AT PINETOWN M13, BACK INTO N3 INTO ALICE STREET DROP AND LOAD PASSENGERS, RETURN ALONG THE FORWARD ROUTE IN RESERVE.					

		transport Department: Transport Province of KwaZulu-Natal		GAZETTE LGKZNG46-2023-FEB REGION: ALL
1)	Application Nu	mber: APP0150547	2)	Gazette Number: LGKZNG46-2023-FEB
3)	Applicant: DP M ID NO. 9209055 Association: M		4)	Applicant Address: 20 PIGEON DRIVE YELLOWWOOD PARK DURBAN 4004
5)	Existing Licence ID NO. NOT API	e Holder: NOT APPLICABLE PLICABLE	6)	Existing Licence Holder Address: NOT APPLICABLE
7)	Type of applica	tion: NEW OPERATING LICENCE	8)	Operating Licence Number: NOTAVAILABLE
9)	Vehicle Type: N	IINIBUS	-, 10)	1 X 15 (SEATED) + 0 (STANDING)
11)	Region: UGU-O	GWINI		
12.1	22064C21004R1	0049099 - MTWALUME TO DURBAN METRO		
	MOORE ROAD		NTO ETNA LANE A	IG THE N2, INTO M4 (ALBERT LUTHULI FREEWAY), LEFT INTO IND PROCEED TO AN APPROVED TAXI RANK AT THE CORNER OF
	STREET, RIGHT			NGATE ROAD, LEFT INTO WARWICK AVENUE, RIGHT INTO ALICE UTHULI FREEWAY) ALONG THE M4, INTO THE M2 AND PROCEED
12.2	22064C2100HE0	00049100 - MTWALUME TO PORT SHEPSTONE		
	RANK (DROP A		IN ROAD, TURN R	HEPSTONE AND HIBBERDENE) LEFT INTO HIBBERDENE SPAR TAXI IGHT INTO BAISLY STREET, RIGHT INTO CONNOR STREET, LEFT SHEPSTONE TAXI RANK.
		DAD, RIGHT INTO ANGLICAN CHURCH ROAD, LEFT	INTO NELSON MA	NDELA AVENUE, RIGHT INTO PORT SHEPSTONE TAXI RANK.
		RGH ROAD INTO INDUSTRIAL AREA, DROP AND PIC	K AND RETURN I	NTO PORT SHEPSTONE TAXI RANK ALONG THE SAME ROUTE.
	AND INTO ISIPC			EN STREET LEFT INTO DURBAN OLD MAIN ROAD TO HIBBERDENE AT TURTON INTO MTWALUME TAXI RANK.
		OFU ROAD TO MABHELENI SHAYA MOYA TAXI RANI	K, DROP AND PICI	K UP, AND RETURN TO MTWALUME TAXI RANK.
		, LEFT INTO CONNOR STREET ALONG RIGHT INTO		GHT INTO PORT SHEPSTONE OLD MAIN ROAD, RIGHT INTO T INTO PORT SHEPSTONE TAXI RANK AND RETURN ALONG SAME
12.3	22064C22063U0	0047688 - 1.7 FROM MTWALUME TAXI RANK TO UM	ZUMBE	
	STORE PICK AN			T TURN MSWILILI D946, ALONG RETURN FROM KWAHLONGWA INTO ETSHENI D950 PICK AND DROP ALONG KWAHLONGWA
	ALONG KWAHL	O CONNOR STREET ALONG RIGHT TURN TO REYNO	TO PORT SHEPST	ONE OLD MAIN ROAD RIGHT TURN INTO BAISLY STREET ALONG NG LEFT TURN TO PORT SHEPSTONE TAXI RANK.
		ROUTES AS ABOVE. ALL LOCAL ROUTES DROP AN	ID PICK UPS.	
12.4	22064C22063V0	0047687 - MTWALUME TO HIBBERDENE		
	INTO N2 FREEV	VAY ALONG LEFT TURN INTO HIBBERDENE SPAR TA		AIN ROAD, RIGHT TURN INTO MTWALUME STATION 79 RIGHT TURN
12.5		0049101 - MTWALUME TO UMZINTO		
	INTO IFAFA BEA		N2 FREEWAY, AL	T INTO MTWALUME STATION, NO 79, LEFT INTO N2 FREEWAY, LEFT ONG N2, LEFT INTO PARK RYNIE AND PROCEED TO UMZINTO
	FROM MTWALU UMZINTO MAIN OR	ROAD AND PROCEED RIGHT INTO UMZINTO TAXI F	RANK.	EFT INTO ESPERANZA MAIN ROAD TO UMZINTO, RIGHT INTO
	PROCEED ALO	NG THE SAME ROUTE TO UMZINTO.	TTBURGH HOSPIT	AL, RIGHT TURN INTO SCOTTBURGH TAXI RANK, DROP OFF, AND
	INTO N2 FREEV	OAD, R104 FROM UMZINTO, LEFT INTO PARK RYNIE	WALUME WEST SI	O N2 FREEWAY, LEFT INTO IFAFA BEACH, R84 DROP AND RETURN IDE OF MTWALUME R79 LEFT INTO PORT SHESPTONE OLD MAIN
1) TAXI RANK ALONG MAIN ROAD RIGHT TURN INTO	HIBBERDENE OLI	D MAIN RIGHT INTO MTWALUME TAXI RANK.

		transport Department: Transport Province of KwaZulu-Nata		GAZETTE LGKZNG46-2023-FEB REGION: ALL
12.6	2206LS22066V10	047685 - MTWALUME TO UMZINTO		
	IFAFA BEACH NO		RIGHT TURN INTO MTWALUME STATION NO.79,LI REEWAY ALONG LEFT TURN INTO PARK RYNIE JRN INTO UMZINTO TAXI RANK.	
	-OR-			
	RIGHT INTO UM SCOTTBURGH H	ZINTO MAIN ROAD ALONG RIGHT TURI	TO OLD MAIN ROAD ALONG LEFT TURN INTO ES I INTO UMZINTO TAXI RANK OR RIGHT TURN INT RGH HOSPITAL RIGHT TURN INTO SCOTTBURGH O UMZINTO TAXI RANK.	O PARK RYNIE OLD MAIN ROAD ALONG
	BACK INTO N2 F	AD UMZINTO LEFT TURN INTO PARK I	RYNIE ROAD RIGHT TURN INTO N2 FREEWAY ALC RIGHT TURN ALONG MTWALUME 79 LEFT TURN I	
	-OR-			
	RETURN FROM RANK.	JMZINTO TAXI RANK ALONG MAIN RO	AD RIGHT TURN INTO HIBBERDENE OLD MAIN RO	DAD ALONG RIGHT TURNS MTWALUME TAXI
12.7	2206LS22067A10	047684 - MTWALUME TO PORT SHEPS	TONE	
	DROP AND PICK	UP THEN TURN LEFT INTO PORT SHE LEFT TURN INTO REYNOLD STREET A	OAD PORT SHEPSTONE AND HIBBERDENE TURI PSTONE OLD MAIN ROAD ALONG RIGHT TURN IN LONG LEFT TURN INTO NELSON MANDELA AVEN	NTO BAISLY STREET RIGHT TURN INTO CONNOR
	-OR-			
			CHURCH ROAD ALONG LEFT TURN INTO NELSC ROAD INTO FACTORIES DROP AND PICK BACK I	ON MANDELA AVENUE ALONG RIGHT TURN INTO INTO PORT SHEPSTONETAXI RANK.

	transport Department: Transport Province of KwaZulu-Natal		GAZETTE LGKZNG46-2023-FEB REGION: ALL		
1)	Application Number: APP0150548	2)	Gazette Number: LGKZNG46-2023-FEB		
3)	Applicant: BS CALUZA ID NO. 6008275590088 Association: BEKEZELA TAXI OWNERS ASSOCIATION	4)	Applicant Address: BOX 42742 ST FAITHS 4642		
5)	Existing Licence Holder: NOT APPLICABLE ID NO. NOT APPLICABLE	6)	Existing Licence Holder Address: NOT APPLICABLE		
7)	Type of application: NEW OPERATING LICENCE	8)	Operating Licence Number: NOTAVAILABLE		
9)	Vehicle Type: MINIBUS	10)	1 X 15 (SEATED) + 0 (STANDING)		
11)	Region: UGU-OGWINI				
12.1	22067A22067A00052413 - ST FAITHS TO PORT SHEPSTONE				
	FROM APPROVED TAXI RANK IN ST FAITHS TURN INTO P68/1 AND IN PORT SHEPSTONE. OFFLOAD, LOAD AND RETURN ALONG THE FOR	NTO P68/2. PRC RWARD ROUTE	ICEED ALONG P68/2, INTO P3-1, INTO APPROVED TAXI RANK IN IN REVERSE.		
12.2	22067A22067A00052414 - ENQANQALA TO PORT SHEPSTONE				
	FROM APPROVED TAXI RANK IN ENQANQALA TURN INTO D921, PRC ALONG P68/1, INTO P68/2. PROCEED ALONG P68/2, INTO P3-1 INTO A ALONG THE FORWARD ROUTE IN REVERSE.	OCEED ALONG I	0921 AND AT THE T-JUNCTION, TURN RIGHT INTO P68/1. PROCEED I RANK IN PORT SHEPSTONE. OFFLOAD, LOAD AND RETURN		
12.3	22067A22067A00052415 - EMVUZANA TO PORT SHEPSTONE				
	FROM APPROVED TAXI RANK IN EMVUZANA INTO A2366 AT THE T-JI INTO P68/2. PROCEED ALONG INTO P68/2, INTO P3-1, INTO AN APPF THE FORWARD ROUTE IN REVERSE.	UNCTION TURN ROVED TAXI RA	RIGHT INTO D1115 OR INTO D945 AND / OR PROCEED WITH D1115, NK IN PORT SHEPSTONE. OFFLOAD, LOAD AND RETURN ALONG		
12.4	22067A22067A00052417 - EMVUZANA TO PORT SHEPSTONE				
	FROM APPROVED TAXI RANK IN EMVUZANA INTO A2366 AT THE T-JUNCTION TURN RIGHT INTOD1115 OR INTO D945 AND / OR PROCEED WITH D1115, INTO P68/2, PROCEED ALONG INTO P68/2, INTO P3-1, INTO AN APPROVED TAXI RANK IN PORT SHEPSTONE. OFFLOAD, LOAD AND RETURN ALONG THE FORWARD ROUTE IN REVERSE.				
12.5	22067A22067A00052418 - NYAMANDE TO PORT SHEPSTONE				
	FROM APPROVED TAXI RANK IN NYAMANDE INTO D859, AT THE T-JU JUNCTION TURN RIGHT INTO P68/2, PROCEED ALONG P68/2, INTO P RETURN ALONG FORWARD ROUTE IN REVERSE.				
12.6	22067A22067A00052419 - ST. FAITHS MISSION TO PORT SHEPSTONE	E			
	FROM APPROVED TAXI RANK IN ST. FAITHS MISSION TURN RIGHT IN INTO APPROVED TAXI RANK IN PORT SHEPSTONE. OFFLOAD, LOAD				
12.7	22067A22067A00052420 - MAHLOMENYAMA TO PORT SHEPSTONE FROM APPROVED TAXI RANK IN MAHLOMENYAMA INTO A2384 INTO	, P68/2, INTO P3	3-1, INTO APPROVED TAXI RANK IN PORT SHEPSTONE. OFFLOAD,		
12.8	LOAD AND RETURN ALONG THE FORWARD ROUTE IN REVERSE. 22067A22067A00052421 - NQCAZOLO TO PORT SHEPSTONE				
12.0	APPROVED TAXI RANK IN NQCAZOLO PROCEED ALONG D933 ROAD ALONG P68/1 INTO P68/2, INTO P3-1, INTO APPROVED TAXI RANK TA ROUTE IN REVERSE.) A2338 ROAD, I XI RANK IN POI	NTO D923 AT THE T-JUNCTION TURN LEFT INTO P68/1, PROCEED RT SHEPSTONE. OFFLOAD, LOAD AND RETURN ALONG FORWARD		
12.9	22067A22067A00052422 - EMABHELENI TO PORT SHEPSTONE				
	FROM APPROVED TAX RANK IN EMABHELENI PROCEED ALONG D92 P68/2, INTO P3-1, INTO APPROVED TAXI RANK IN PORT SHEPSTONE				
12.10	22067A22067A00052423 - MAWULENI TO PORT SHEPSTONE				
	FROM MAWULENI TO PORT SHEPSTONE: FROM APPROVED TAXI RA THE T-JUNCTION, TURN RIGHT INTO P68/1, INTO P68/2. PROCEED A OFFLOAD, LOAD AND RETURN ALONG FORWARD ROUTE IN REVERS	LONG P68/2 IN			
12.11	2206F12206LS10119263 - GUBHUZA TO DURBAN.				
	FROM GUBHUZA ON ROAD D1054 TO ITS JUNCTION WITH D924 BEC WITH N2 (TOLL ROAD) ALONG THE N2 LEFT M4 (CHIEF ALBERT LUTH INTO WARWICK AVENUE, LEFT INTO ETNA LANE AND PROCEED TO	HULI FREEWAY	LEFT TO MOORE ROAD OFF RAMP, ALONG MOORE ROAD RIGHT		
	RESTRICTION: RESTRICTED FROM PICKINGUP ON THE INRWARD JC DURBAN AND RESTRICTEDE FROM SETTING DOWN ON THE OUTWA INTERSECTION.				
12.12	2206LS22067A10052412 - ST WILLIAMS TO PORT SHEPSTONE				
	FROM APPROVED TAXI RANK IN ST WILLIAM TURN INTO D924, AND INTO P68/2, INTO P3-1, INTO APPROVED TAXI RANK IN PORT SHEPS				

		transport Department: Transport Province of KwaZulu-Natal		GAZETTE LGKZNG46-2023-FEB REGION: ALL	
1)	Application Nur	nber: APP0150549	2)	Gazette Number: LGKZNG46-2023-FEB	
3)	Applicant: EP; (ID NO. 6805050 Association: BE		4)	Applicant Address: PO BOX 49948 DWESHULA PORT SHEPSTONE 4247	
5)	Existing Licenc ID NO. NOT APP	e Holder: NOT APPLICABLE PLICABLE	6)	Existing Licence Holder Address: NOT APPLICABLE	
7)	Type of applica	tion: NEW OPERATING LICENCE	8)	Operating Licence Number: NOTAVAILABLE	
9)	Vehicle Type: N		0) 10)	1 X 15 (SEATED) + 0 (STANDING)	
11)	Region: UGU-O		,		
12.1	22067A22067A0	0052413 - ST FAITHS TO PORT SHEPSTONE			
		ED TAXI RANK IN ST FAITHS TURN INTO P68/1 AND INTO NE. OFFLOAD, LOAD AND RETURN ALONG THE FORWA		CEED ALONG P68/2, INTO P3-1, INTO APPROVED TAXI RANK IN IN REVERSE.	
12.2	22067A22067A0	0052414 - ENQANQALA TO PORT SHEPSTONE			
	ALONG P68/1, IN			0921 AND AT THE T-JUNCTION, TURN RIGHT INTO P68/1. PROCEED I RANK IN PORT SHEPSTONE. OFFLOAD, LOAD AND RETURN	
12.3	22067A22067A0	0052415 - EMVUZANA TO PORT SHEPSTONE			
	INTO P68/2. PR	ED TAXI RANK IN EMVUZANA INTO A2366 AT THE T-JUNG OCEED ALONG INTO P68/2, INTO P3-1, INTO AN APPROV ROUTE IN REVERSE.	CTION TURN ED TAXI RAI	RIGHT INTO D1115 OR INTO D945 AND / OR PROCEED WITH D1115, NK IN PORT SHEPSTONE. OFFLOAD, LOAD AND RETURN ALONG	
12.4	22067A22067A0	0052417 - EMVUZANA TO PORT SHEPSTONE			
	INTO P68/2, PR0			RIGHT INTOD1115 OR INTO D945 AND / OR PROCEED WITH D1115, IK IN PORT SHEPSTONE. OFFLOAD, LOAD AND RETURN ALONG	
12.5	22067A22067A0	0052418 - NYAMANDE TO PORT SHEPSTONE			
	JUNCTION TUR	ED TAXI RANK IN NYAMANDE INTO D859, AT THE T-JUNC N RIGHT INTO P68/2, PROCEED ALONG P68/2, INTO P3-1 S FORWARD ROUTE IN REVERSE.	TION TURN	INTO A2899. PROCEED ALONG A2899 INTO A2900 AND AT THE T- OVED TAX RANK IN PORT SHEPSTONE. OFFLOAD, LOAD AND	
12.6	22067A22067A0	0052419 - ST. FAITHS MISSION TO PORT SHEPSTONE			
	INTO APPROVE	D TAXI RANK IN PORT SHEPSTONE. OFFLOAD, LOAD AN		A2337, INTO A2337, INTO D1054, INTO A2331, INTO P68/2 INTO P3-1 ALONG THE FORWARD ROUTE IN REVERSE.	
12.7		0052420 - MAHLOMENYAMA TO PORT SHEPSTONE			
		ED TAXI RANK IN MAHLOMENYAMA INTO A2384 INTO, P6 JRN ALONG THE FORWARD ROUTE IN REVERSE.	8/2, INTO P3	-1, INTO APPROVED TAXI RANK IN PORT SHEPSTONE. OFFLOAD,	
12.8	22067A22067A0	0052421 - NQCAZOLO TO PORT SHEPSTONE			
		TO P68/2, INTO P3-1, INTO APPROVED TAXI RANK TAXI F		NTO D923 AT THE T-JUNCTION TURN LEFT INTO P68/1, PROCEED RT SHEPSTONE. OFFLOAD, LOAD AND RETURN ALONG FORWARD	
12.9	22067A22067A0	0052422 - EMABHELENI TO PORT SHEPSTONE			
				INTO A2340 AND AT THE T-JUNCTION, TURN LEFT INTO P68/1, INTO AD AND RETURN ALONG FORWARD ROUTE IN REVERSE.	
12.10	22067A22067A0	0052423 - MAWULENI TO PORT SHEPSTONE			
	THE T-JUNCTIO			NI, INTO D859. PROCEED ALONG D859 AND PASS DWESHULU, AT O P3-1, INTO APPROVED TAXI RANK IN PORT SHEPSTONE.	
12.11	2206F12206LS1	0119263 - GUBHUZA TO DURBAN.			
	WITH N2 (TOLL		I FREEWAY)) ITS JUNCTION WITH P68/1 BECOMING P68/2 TO ITS JUNCTION LEFT TO MOORE ROAD OFF RAMP, ALONG MOORE ROAD RIGHT TNA LANE AND RETURN.	
	DURBAN AND R	ESTRICTEDE FROM SETTING DOWN ON THE OUTWARD		RECEIVING THE UMTENTWENI INTERSECTION UNTIL REACHING	
12.12	2206LS22067A1	0052412 - ST WILLIAMS TO PORT SHEPSTONE			
	FROM APPROVED TAXI RANK IN ST WILLIAM TURN INTO D924, AND PROCEED INTO D923. PROCEED ALONG D923 INTO P68/1. PROCEED ALONG P68/1 INTO P68/2, INTO P3-1, INTO APPROVED TAXI RANK IN PORT SHEPSTONE. OFFLOAD, LOAD AND RETURN ALONG THE FORWARD ROUTE IN REVERSE				

		transport Department: Transport Province of KwaZulu-Natal		GAZETTE LGKZNG46-2023-FEB REGION: ALL
1)	Application Num	ber: APP0150551	2)	Gazette Number: LGKZNG46-2023-FEB
3)	Applicant: WM M. ID NO. 690725557 Association: IZIN		4)	Applicant Address: PO BOX 134 IZINGOLWENI 4260
5)	Existing Licence ID NO. NOT APPL	Holder: NOT APPLICABLE ICABLE	6)	Existing Licence Holder Address: NOT APPLICABLE
7)	Type of application	on: NEW OPERATING LICENCE	8)	Operating Licence Number: NOTAVAILABLE
9)	Vehicle Type: MIN	NIBUS	10)	1 X 15 (SEATED) + 0 (STANDING)
11)	Region: UGU-OG	WINI		
12.1	21008S21004R100	50684 - IZINGOLWENI TO DURBAN		
) TAXI RANK IN IZINGOLWENI, TURN LEFT INTO N2-22, LOAD AND RETURN ALONG THE FORWARD ROUTE IN		EFT INTO M4. PROCEED ALONG M4 TO DURBAN APPROVED TAXI
12.2		50687 - IZINGOLWENI TO EDEN STORE	INLVENSE.	
	FROM IZINGOLWE REVERSE.	ENI TAXI RANK TAKE P284 TO EDEN STORE APPROVE	D TAXI RANK	. OFFLOAD, LOAD AND RETURN ALONG THE FORWARD ROUTE IN
12.3	21008S21008S000	50709 - IZINGOLWENI RURAL TO HARDING		
	FROM IZINGOLWE FORWARD ROUTE		6 N2-22 INTO	HARDING TAXI RANK.OFFLOAD, LOAD AND RETURN ALONG THE
12.4	21008S21008S000	50719 - IZINGOLWENI TO MARGATE		
	FROM IZINGOLWE ROUTE.	ENI TAXI RANK TAKE P284 AND TURN LEFT TO P732 AI	ND STRAIGH	T TO MARGATE TAXI RANK AND RETURN ALONG THE SAME
12.5	21008S21008S000	50736 - IZINGOLWENI TO ORIBI FLATS		
	FROM IZINGOLWE	ENI TAXI RANK TURN TO N2-22 ORIBI FLATS AND RETU	JRN ALONG	THE SAME ROUTE.
12.6	21008S21008S000	50769 - IZINGOLWENI TO THONJENI / MAHLABATHINI.		
L			D860 TO TH	ONJENI / MAHLABATHINI AND RETURN ALONG THE SAME ROUTE.
12.7		50773 - IZINGOLWENI TO THUNGWA TAXI RANK.		
	FROM IZINGOLWE		D1084 TO TH	UNGWA TAXI RANK. OFFLOAD, LOAD AND RETURN ALONG THE
12.8	21008S2100HE100	050765 - IZINGOLWENI TO PORT SHEPSTONE TAXI RA	NK.	
	FROM IZINGOLWE		STRAIGHT 1	HROUGH TO PORT SHEPSTONE TAXI RANK AND RETURN ALONG
12.9	22064C2206LS100	50681 - IZINGOLWENI TO CHIBINI		
) TAXI RANK IN IZINGOLWENI TURN RIGHT INTO P284, THE FORWARD ROUTE IN REVERSE.	INTO N2,TUR	N LEFT INTO P58, TO CHIBINI TAXI RANK. OFF LOAD, LOAD AND
12.10	2209WC2209WC0	0050609 - IZINGOLWENI TO GCILIMA BAMBULA		
) TAXI RANK IN IZINGOLWENI, INTO P284. PROCEED A CILIMA TAXI RANK, OFFLOAD, LOAD AND RETURN ALC		NTO APPROVED TAXI RANK BAMBULA TAXI RANK, TURN LEFT TO WARD ROUTE IN REVERSE.

		transport Department: Transport Province of KwaZulu-Natal		GAZETTE LGKZNG46-2023-FEB REGION: ALL		
1)	Application Nur	nber: APP0150552	2)	Gazette Number: LGKZNG46-2023-FEB		
,	Applicant: BG M ID NO. 4804225 Association: ZA		4)	Applicant Address: P.O.BOX 2253 MARGATE 4275		
	Existing Licenc ID NO. NOT APP	e Holder: NOT APPLICABLE PLICABLE	6)	Existing Licence Holder Address: NOT APPLICABLE		
7)	Type of applica	tion: NEW OPERATING LICENCE	8)	Operating Licence Number: NOTAVAILABLE		
9)	Vehicle Type: N	IINIBUS	10)	1 X 15 (SEATED) + 0 (STANDING)		
11)	Region: UGU-O	GWINI				
12.1	22067A22067A0	0051981 - PORT SHEPSTONE TO MBOTSHE				
		EPSTONE APPROVED TAXI RANK INTO RYDER STREE REA. OFF LOAD AND RETURN ALONG FORWARD ROUT		INTO PORT SHEPSTONE OLD MAIN ROAD CR 107 AND PROCEED		
12.2		0051983 - PORT SHEPSTONE TO MGANKA		L		
	FROM PORT SH	EPSTONE APPROVED TAXI RANK INTO RYDER STREE	T TURN RIGHT	INTO PORT SHEPSTONE OLD MAIN ROAD CR 107 PROCEED		
	ALONG R107 AN REVERSE.	ID PASS BHOBHOYI TURN LEFT INTO D1014 AND PROC	EED TO MGA	NKA. OFF LOAD, LOAD AND RETURN ALONG FORWARD ROUTE IN		
12.3	KZPRERC27170	62 - MURCHISON (REHOBOTH) TO PORT SHEPSTONE				
	REHOBOTH AND ALONG THE WA AND TURN PRO RYDER STREET CROSS R102 AM	D RETURN BACK INTO MAIN HARDING ROAD PROCEED Y TURN RIGHT INTO RYDER STREET ANOTHER RIGHT CEED TO PASS MARBURG AND TURN LEFT INTO NELS ANOTHER RIGHT INTO DENNIS SHEPSTONE ROAD AN ID TURN LEFT INTO SINCLAIR ROAD PICK AND DROP II	TO MARBUR INTO DENNIS ON MANDELA ID LEFT INTO NTO ORIBI PL/	RIGHT INTO D412 ESPERANZER DRIVE PICK AND DROP TO 3 AND TURN LEFT INTO NELSON MANDELA DRIVE PICK AND DROP SHEPSTONE ROAD AND LEFT INTO CORNER STREET PROCEED DRIVE PICK AND DROP ALONG THE WAY TURN RIGHT INTO CORNER STREET PROCEED AND TURN RIGHT INTO BAZLEY IZA THEN PROCEED INTO AIKEN STREET TURN LEFT ON NELSON DNE TAXI RANK AND RETURN BACK USING THE SAME ROUTES AS		
12.4	KZPRERC27171	11 - MURCHISON (ORIBI FLATS) TO PORT SHEPSTONE				
		SON TAXI RANK TURN LEFT INTO MAIN HARDING ROAD URN AND TURN LEFT INTO MAIN HARDING ROAD PROC		EFT INTO P262 ORIBI FLATS PICK AND DROP PROCEED TO IDWALA BURG TURN LEFT TO NELSON MANDELA DRIVE.		
12.5	KZPRERC2717160 - MURCHISON (MADAKANE) TO PORT SHEPSTONE FROM MURCHISON TAXI RANK TURN RIGHT INTO MAIN HARDING ROAD THEN LEFT INTO D1098 INTO MADAKANE AREA PICK AND DROP ALONG THE WAY AND RETURN BACK INTO HARDING MAIN ROAD TURN RIGHT PROCEED INTO MARBURG PICK AND DROP. TURN LEFT INTO NELSON MANDELA DRIVE PICK AND DROP ALONG THE WAY TURN RIGHT INTO RYDER STREET ANOTHER RIGHT INTO DENNIS SHEPSTONE ROAD LEFT INTO CORNER STREET PROCEED AND TURN RIGHT INTO BAZLEY CROSS RI02 AND TURN LEFT INTO SINCLAIR ROAD PICK AND DROP INTO ORIBI PLAZA THEN PROCEED INTO AIKEN STREET TURN LEFT ON NELSON MANDELA DRIVE THEN RIGHT IN RYDER STREET PROCEED INTO PORT SHEPSTONE TAXI RANK AND RETURN BACK USING THE SAME ROUTES AS DESCRIBED.					
12.6	KZPRERC27172	09 - MURCHISON (JESUS) TO PORT SHEPSTONE				
	AND DROP INTO PICK AND DROP STREET PROCE PROCEED INTO) SASTI ROAD AND TURN LEFT INTO DAIRY ROAD CRO P ALONG THE WAY TURN RIGHT INTO RYDER STREET / ED AND TURN RIGHT INTO BAZLEY CROSS R102 AND	SS P464 INTO ANOTHER RIG TURN LEFT IN	EFT INTO KWANGWABE PROCEEDING INTO JESUS LOCATION PICK PROTEA ROAD THEN TURN LEFT INTO NELSON MANDELA DRIVE HT INTO DENNIS SHEPSTONE ROAD AND LEFT INTO CORNER TO SINCLAIR ROAD PICK AND DROP INTO ORIBI PLAZA THEN HT INTO RYDER STREET PROCEED INTO PORT SHEPSTONE TAXI		
12.7	KZPRERC27172	58 - MURCHISON TO (MBOTSHA) TO PORT SHEPSTONE	E (ALTERNATI	VE)		
	PASSING MGAN DROP ALONG T PROCEED AND INTO AIKEN STR	IKA AND TURN BACK INTO MAIN HARDING ROAD PROC HE WAY TURN RIGHT INTO RYDER STREET ANOTHER TURN RIGHT INTO BAZLEY CROSS R102 AND TURN LE	EED INTO MA RIGHT INTO D FT INTO SINCI	IGHT INTO D1014 PICK AND DROP PROCEED INTO MBOTSHA RBURG TURN LEFT INTO NELSON MANDELA DRIVE AND PICK AND ENNIS SHEPSTONE ROAD AND LEFT INTO CORNER STREET AIR ROAD PICK AND DROP INTO ORIBI PLAZA THEN PROCEED /DER STREET PROCEED INTO PORT SHEPSTONE TAXI RANK AND		
12.8	KZPRERC27173	07 - MURCHISON TO IZINGOLWENI				
				ONG MAIN HARDING ROAD DROP ALONG THE WAY TURN LEFT NO PASSENGER USING THE SAME ROUTES AS DESCRIBED.		
12.9	KZPRERC27173	56 - MURCHISON TO PORT SHEPSTONE				
	MASHEMBENI, (MANDELA DRIV INTO CORNER S PLAZA THEN PF	GANYAZA, NDUNENI, NOBAMBA, JOJI, ABC, NGWABE, N E PICK AND DROP ALONG THE WAY TURN RIGHT INTO STREET PROCEED AND TURN RIGHT INTO BAZLEY CRC XOCEED INTO AIKEN STREET TURN LEFT ON NELSON N URN BACK USING THE SAME ROUTES AS DESCRIBED	YENYEZI, ME RYDER STRE DSS R102 AND	NOP MAVESHE, CROSS ROADS, NKONKA, KWASTHOLE, KING, RLEWOOD, MARBURG PROCEED ALONG TURN LEFT INTO NELSON ET ANOTHER RIGHT INTO DENNIS SHEPSTONE ROAD AND LEFT D'TURN LEFT INTO SINCLAIR ROAD PICK AND DROP INTO ORIBI VE THEN RIGHT INTO RYDER STREET PORT SHEPSTONE TAXI		
12.10	KZPRERC27174	05 - MURCHISON (ILLOVO MILLS) TO PORT SHEPSTON	E			
	PROCEED INTO PROCEED INTO STREET ANOTH AND TURN LEFT	ILLOVO MILLS AND TURN LEFT INTO PELICAN ROAD A REYNOLDS STREET AND TURN RIGHT INTO NELSON I IER RIGHT INTO DENNIS SHEPSTONE ROAD AND LEFT I INTO SINCLAIR ROAD PICK AND DROP INTO ORIBI PL	ND TURN RIG MANDELA DRI INTO CORNEI AZA THEN PRI	RBURG PICK AND DROP TURN LEFT INTO LEFT INTO P464 HT INTO ALBERSVILLE ROAD AND LEFT INTO MEMORIAL ROAD VE PICK AND DROP ALONG THE WAY TURN RIGHT INTO RYDER R STREET PROCEED AND TURN RIGHT INTO BAZLEY CROSS R102 DCEED INTO AIKEN STREET TURN LEFT INTO -NELSON MANDELA YANK AND RETURN BACK USING THE SAME ROUTES AS		



transport

Department: Transport

Province of KwaZulu-Natal



REGION: ALL

12.11 KZPRERC2717454 - MURCHISON (MKHOLOMBE) TO PORT SHEPSTONE

FROM MURCHISON TAXI RANK TURN LEFT INTO MAIN HARDING ROAD AND TURN LEFT INTO MKHOLOMBE RETURN BACK INTO CROSS MAIN HARDING ROAD INTO PALM ROAD (MERLEWOOD) AND TURN RIGHT (UNKNOWN ROAD) BACK INTO MAIN HARDING ROAD PROCEED TO PASS MARBURG AND TURN LEFT INTO NELSON MANDELA DRIVE PICK AND DROP ALONG THE WAY TURN RIGHT INTO RYDER STREET ANOTHER RIGHT INTO DENNIS SHEPSTONE ROAD AND LEFT INTO CORNER STREET PROCEED AND TURN RIGHT INTO BAZLEY CROSS RI02 AND TURN LEFT INTO SINCLAIR ROAD PICK AND DROP INTO ORIBI PLAZA THEN PROCEED INTO AIKEN STREET TURN LEFT ON NELSON MANDELA DRIVE THEN RIGHT INTO RYDER STREET PROCEED INTO PORT SHEPSTONE TAXI RANK AND RETURN BACK USING THE SAME ROUTES AS DESCRIBED.

	transport Department: Transport		GAZETTE LGKZNG46-2023-FEB		
	Province of KwaZulu-Natal		REGION: ALL		
1) 3)	Application Number: APP0150553 Applicant: J CELE ID NO. 9006110481080 Association: GAMALAKHE TAXI OWNERS ASSOCIATION	2) 4)	Gazette Number: LGKZNG46-2023-FEB Applicant Address: PO BOX1691 MARGATE		
5)	Existing Licence Holder: NOT APPLICABLE ID NO. NOT APPLICABLE	6)	4275 Existing Licence Holder Address: NOT APPLICABLE		
7)	Type of application: NEW OPERATING LICENCE	8)	Operating Licence Number: NOTAVAILABLE		
9)	Vehicle Type: MINIBUS	10)	1 X 15 (SEATED) + 0 (STANDING)		
11)	Region: UGU-OGWINI				
12.1	2206EX22067A00055114 - GAMALAKHE TO PORT SHEPSTONE VIA SHE	LLY BEACH R	OUTE DESRIPTION:		
	FROM GAMALAKHE TOWNSHIP, OUR TAXIS PROCEED STRAIGHT TO S PROCEED TO R620, TURN RIGHT ONTO R012, TURN LEFT ONTO BAZL SHEPSTONE STREET AND BACK, TURN LEFT ONTO RYDER STREET, T LEFT ONTO MBANGO VALLEY AND BACK, TURN LEFT ONTO ALBERVIL ROAD,TURN RIGHT ONTO N2 AND BACK TO R102, TURN LEFT ONTO R STREET OR STRAIGHT TO AIKEN STREET, TURN RIGHT ONTO R102/ N ABOVE.	EY STREET, T FURN LEFT ON LE ROAD, TUI MAIN HARDING	URN RIGHT ONTO REYNOLD STREET, TURN LEFT ONTO DENNIS ITO BAZLEY STREET, TURN LEFT ONTO REYNOLD STREET, TURN RN LEFT ONTO UMZIMKHULU SUGAR MILL ROAD /OLD DURBAN THROUGH ESCOMBE STREET, TURN RIGHT ONTO REYNOLD		
	FROM GAMALAKHE TOWNSHIP, INKULU, EMQOLOMBENI, QINABOUT, ESIGEDLENI, KWAXABA AND THEMBELIHLE PICKING AND DROPPING OFF PASSENGERS IN THE FOLLOWING AREA:- ST MICHAELS, SURF BAY, MYOLA, BEAXH TERMINUS, DAWN VIEW, OLD MAC DONALD, SHELLY BEACH, DRIVE IN NASH SERVICE STATION, ESAVIDI TECHNICAL COLLEGE, ZEBRA-MBANGO VALLEY, OGWINI REGIONAL OFFICE, PICKS PAY, PORT SHEPSTONE PROVINCIAL HOSPITAL, PORT SHEPSTONE POST OFFICE SHOPRITE CHECKERS, O.K. FURNITURE STORE, PORT SHEPSTONE HIGH SCHOOL, PORT SHEPSTONE JUNIOR PRIMARY, PORT SHEPSTONE SENIOR PRIMARY, SUID-NATAL HOERSKOOL, SUID-NATAL PRIMERE SKOOL, PO SHEPSTONE PRIMARY, PORT SHEPSTONE SECONDARY SCHOOL, JAI HINDU PRIMARY, R.A. ENGAR PRIMARY, MARBURG PRIMARY, MERLEWOOD PRIMARY, MERLEWOOD SECONDARY, MARBURG SECONDARY, MERLEWOOD PRIMARY AND MERLEWOOD PRE-PRIMARY SCHOOL. DECISION: APPROVED.				
12.2	2 2206EX22067A00056412 - GAMALAKHE TO PORT SHEPSTONE ROUTE DESCRIPTION: FROM GAMALAKHE TOWNSHIP, TURN LEFT ONTO IZOTSHA/ OLD MAIN BUSHVALE ROAD, TURN RIGHT ONTO R102, TURN LEFT ONTO MAIN HARDING ROAD TO ESCOMBE STREET, TURN RIGHT ONTO AIKEN STREET, TURN LEFT ONTO REYNOLD STREET, TURN LEFT ONTO BAZLEY STREET, TURN RIGHT ONTO N2/R102, TURN LEFT ONTO R620, TURN LEFT ONTO MARINE DRIVE, TURN LEFT TO TO BAZLEY STREET, TURN ROAD, PROCEED ONTO WARTSKI DRIVE, PROCEED TO ROOSEVELDT ROAD, TURN LEFT ONTO TEDDER ROAD AND BACK, TURN LEFT ONTO BOBBY LOCK ROAD, TURN ONTO LOUIS BOTH AVENUE, TURN LEFT ONTO LINKS ROAD, TURN LEFT ONTO TEDDER ROAD AND BACK, TURN LEFT ONTO BUSHVALE ROAD OR FROM BOBBY LOCK ROAD, TURN LEFT ONTO DURN RIGHT ONTO BUSHVALE ROAD OR FROM BOBBY LOCK ROAD TURN RIGHT TO LINKS ROAD, TURN LEFT TO TEDDER ROAD, PROCEED TO ALEXANDER ROAD, TURN LEFT ONTO BUSHVALE ROAD TO GAMALAKHE OR BACK TO PORT SHEPSTONE. STOPPING POINTS: PICK UP AND DROP OF PASSENGERS FROM THE FOLLOWING AREAS:- GAMALAKHE TOWNSHIP, INKULU, QINABOUT, SOLTON, PORT SHEPSTONE / ESAVIDI TECHNICAL COLLEGE, PORT SHEPSTONE HOSPITAL, PICK 'N PAY, PORT SHEPSTONE POST OFFICE, O.K. FURNITURE, SHOPRITE CHECKERS, OLD MAC DONALD, DAWN VIEW, BEACH TERMINUS, MYOLA, SURF BAY, ST MICHAEL'S SHELLY BEACH, ESKOM, IVUNGU, IKOMITI EZINYONINI, MANABA FEDERATED TIMBERS, BP GARAGE, ENGINE GARAGE, SPAR SUPERMARRET, MANABA, ENKONGWENI, MARGATE TOWN, CHECKERS, SHOPRITE CHECKERS, CHECKERS, MARGATE POLICE STATION, PICK 'N PAY, VILLAGE OF HAPPINESS, MARGATE SPORTS SCHOOL, MARGATE PROVINCIAL HOSPITAL, MARGATE PRE-PRIMARRY, MARGATE PRIMARY, MARGATE AIRPORT, SOUTH COAST ACADEMY, KWAGAAGXA, EZINSIMBINI/ LUSTRE PLATING, KWAMALANDELA, MARGATE EXTENSION 387.				
12.3					
12.4	2206EX22067A00056418 - GAMALAKHE VIA MARGATE TO PORT SHEPS MARGATE - GAMALAKHE TAXI OWNERS ASSOCIATION TAXIS FROM TI MARGATE USING MARINE DRIVE, TURN RIGHT ONTO ERAMUS ROAD, ALEXANDER ROAD, TURN RIGHT ONTO TEDDER STREET, PROCEED T ROAD, PROCEED TO ROOSEVELDT STREET, WARSTKI DRIVE, TURN L LEFT ONTO BAZLEY STREET, TURN RIGHT ONTO CONNER STREET, T STREET, AND BACK TO RYDER STREET, TURN RIGHT ONTO ESCOMBI STREET, TURN LEFT ONTO MBANUO VALLEY ROAD AND BACK, TURN ROAD, TURN RIGHT ONTO N2 AND BACK. TURN LEFT ONTO MAIN HAR THE SAME ROUTE AS MENTIONED ABOVE. STOPPING POINTS: OUR T PASSENGERS FROM THE FOLLOWING AREAS: CHECKERS, PRIDE ANI CHECKERS, MARGATE SPORTS SCHOOL, MARGATE PRE - PRIMARY, ' MARGATE AIRPORT, EZIMSIMBINI, 'LUSTRE PLATINU, KWAMALANDEL EZINYOWINI, KOMITI, ST MICHAEL'S, SURF BAY, ESKOM, SHELLY BEA SERVICE STATION, PORT SHEPSTONE/ESVIDI TECHNICAL COLLEGE, N'PAY, PORT SHEPSTONE HIGH SCHOOL, PORT SHEPSTONE SROU JAHIHOU, MARBURG PRIMARY, MERLERWOOD PRIMARY, MERLERWOOD BACK TO MARGATE USING THE ABOVE MENTIONED ROUTE. DECISIO	HEIR PICK UP PROCEED TC TO LOUIS BOT LEFT ONTO RE URN LEFT ON E STREET, TU LEFT ONTO A DING ROAD, I AXIS FROM O D PRIDE, MAR CH, MYOLA, B OUWINI REGIC CIAL HOSPITT JIOR PRIMARY JIOR PRIMARY	POINT IN MARGATE TOWN PICK UP PASSENGERS FROM WARSTKI DRIVE, ROOSEVELDT STREET, TURN RIGHT ONTO HA AVENUE, LINKS ROAD, BOBBY LOCK AND BACK TO PETER 20, PROCEED TO MARINE DRIVE, TURN RIGHT ONTO R102, TURN TO REYNOLD STREET, TURN LEFT ONTO DENNIS SHEPSTONE RN LEFT ONTO ROBINSON STREET, TURN LEFT ONTO REYNOLD LBERSVILLE ROAD, TURN LEFT ONTO UMZIMKHULU/OLD DURBAN PROCEED TO ESCOMBE STREET, RETURN TO MARGATE USING UR PICK UP POINTS IN MARGATE PICK UP AND DROP OFF GATE TOWN, MARGATE POLICE STATION, PICK 'N PAY, SHOPRITE JAPPINESS, MARGATE PRIVATE HOSPITAL, EXTENSION 387, (A, SOUTH COAST ACADEMY, ENKONGWENI, MANABA, EACH TERMINUS, DRIVE INN, DAWN VIEWOLD MAC DONALD, NASH DNAL OFFICE, OSLO BEACH, ZEBRAV UMBAUGO VALLEY, PICK IL, PORT SHEPSTONE JUNIOR PRIMARY, PORT SHEPSTONE (, PORT SHEPSTONE PRIMARY, MARBURG SECONDARY, AND		

		trancnart		0 A 7 E T T E
M		transport		GAZETTE
25		Department: Transport		LGKZNG46-2023-FEB
	And and a state	Province of KwaZulu-Nata	I	REGION: ALL
12.5	2206EX2206EZ0	0055111 - GAMALAKHE TO MARGATE.		
	TURN LEFT ONT PASS SEASLOP MARINE DRIVE, SHEPSTONE ST ONTO MBANGO	O LOUIS BOTHA AVENUE, TURN RIGH ES, PROCEED TO WARTSKI DRIVE, TH TURN RIGHT ONTO R102, TURN LEFT REET AND BACK, TURN LEFT ONTO R VALLEY ROAD AND BACK TO ALBERS	SHVALE ROAD, TURN LEFT INTO BOBBY LOCK, TU T INTO BOBBY LOCK, TURN, RIGHT ONTO LINKS F ROUGH ERASMUS ROAD, TURN RIGHT ONTO MAR ONTO BAZLEY STREET, TURN LEFT ONTO REYNO VDER STREET, TURN RIGHT ONTO ESCOMBE STR VILLE ROAD, TURN LEFT ONTO UMZIMKHULU SUG I HARDING ROAD OR PROCEED TO R102 AND BAC	XOAD, TURN RIGHT ONTO ROOSEVELDT ROAD, RINE DRIVE, PROCEED TO R620 THROUGH TO ILD STREET, TURN LEFT ONTO DENNIS KEET, TURN LEFT ONTO REVNOLD, TURN LEFT SAR MILL ROAD PROCEED TO MARBURG, TURN
	STOPPING POIN			
	UP AND DROPP HOSPITAL MAR(STATION, VILLA EZINYONINI, IVL SERVICE STATI PAY, PORT SHE SHEPSTONE HI SHEPSTONE PR	ING OFF PASSENGERS IN THE FOLLO) SATE SPORT SCHOOL, MARGATE PRE GE OF HAPPINESS, CHECKERS, PICK I JNGU, IKOMITI ST MICHAEL'S SURF BA ON, PORT SHEPSTONE / ESAVIDI TECI- PSTONE PROVINCIAL HOSPITAL, POR 3H SCHOOL, PORT SHEPSTONE JUNIC IMARY SCHOOL, PORT SHEPSTONE S OL, R.A ENGAR PRIMARY SCHOOL, ME	ESIGEDLENI, EMQOLOMBENI, ESIKHALENI, THEME WING AREA: MARGATE EXTENSION 387, EZINSIME -PRIMARY SCHOOL, MARGATE PRIMARY SCHOOL N PAY, SHOPRITE CHECKERS, KWAMALANDELA, H Y, SHELLY BEACH, MYOLA BEACH TERMINUS, OLI HNICAL COLLEGE, OGWINI REGIONAL OFFICE, OS T SHEPSTONE POST OFFICE, SHOPRITE CHECKE! R PRIMARY SCHOOL, PORT SHEPSTONE SENIOR ECONDARY SCHOOL, JAIHINDU PRIMARY SCHOLI ERLEWOOD SECONDARY SCHOOL, MERLEWOOD	3// LUSTRE PLATING, MARGATE PRIVATE , SOUTH COAST ACADEMY, MARGATE POLICE (WAGXAGXA, ENKONGWENI, MANABA, D MAC DONALD, DRIVE-IN, DAWN VIEW, NASH LO BEACH, ZEBRAMBANGO VALLEY, PICK 'N RS IN PORT SHEPSTONE TOWN, PORT PRIMARY, SUID-NATAL HOERSKOOL, PORT L, MARBURG SECONDARY SCHOOL, MARBURG
12.6	2206EX2206EZ0	0056417 - GAMALAKHE VIA MARGATE	VIA IVUNGU/ST MICHAEL/SHELLY BEACH/IZOTSHA	ROUTE DESCRIPTION:
	ESKOM, SHELLY TO WARSTKI DF LOCK AND BACI ASSOCIATION'S QIMAABOUT, ES HAPPINESS, MA	Y BEACH AND BACK STILL USING MARI RIVE ONTO ROOSEVELDT STREET PICI V., USING THE SAME ROUTE AS MENTI TAXIS PICK UP AND DROP OFF PASS BIGEDLENI, KWAXABA, ST MICHAELS, S RGATE PRIVATE HOSPITAL, MARGATE U, LUSTRE PLATING OR VIA ZOTSHA L	ONTO LAMALIA STRAIGHT TO ST MICHAEL'S, TUR NE DRIVE, TURN LEFT INTO MARGATE TOWN, TUI KING UP AND DROPPING OF PASSENGERS, PROC DNED - ABOVE BACK TO GAMALAKHE TOWNSHIP, INGERS FROM GAMALAKHE TOWNSHIP, INKULY, HELLY BEACH, IVUNGU EZINYONINI, MANABA, EN SPORT SCHOOL, MARGATE PRE-PRIMARY, MAR ISING BUSHYVALE ROAD ZOTSHA, TURN RIGHT C	RN RIGHT ONTO ERASMUS ROAD, PROCEED EED ONTO TEDDER STREET, ACROSS BOBBY STOPPING POINTS: MARGATE - GAMALKHE THEMBALIHLE, EMQOLOMBENI, ENSAMUWINI, IKONGWENI, MARGATEIN TOWN, VILLAGE OF GATE PRIMARY, SOUTH COAST ACADEMY,
12.7	KZPRERC27249	3/1 - 1.4 GAMALAKHE TO MARGATE		
	ALTERNATE RO	UTE 2		
	FORWARD JOUI	RNEY		
	ALONG D202, TI 5 / VIENNA DR. E UVONGO — TUE OFF EN ROUTE SEASLOPES RD TURN LEFT INT(INTO AND ALON COLLINGWOOD RETIEF ST 67 — MC CULLUM RD AND ALONG MA ALONG TEDDEF DROP OFF NEX PUBLIC LIBRAR NORTH DR — 2 — 82 AND BAC	JRN LEFT INTO AND ALONG HILLSIDE 30ND AVE / TURN RIGHT INTO AND AL 30ND AVE / TURN RIGHT INTO AND AL 30ND AVE / TURN RIGHT RETURN TO UVONGO DR TURN RIGHT 0 AND ALONG AZALEA ST 9, 93, TURN 1 AND ALONG AZALEA ST 9, 93, TURN 1 GWINGATE AVE, TURN LEFT INTO AND 1 84 44, TURN LEFT INTO AND ALONG 29, TURN LEFT INTO AND ALONG ROC 39 — 1, TURN RIGHT INTO AND ALONG 30 — 1, TURN RIGHT INTO AND ALONG NOR 30 — 1, TURN RIGHT INTO AND ALONG NOR 40 — SHEPSTONE AVE 10 — PICK UP 7, TURN RIGHT INTO AND ALONG NOR 30 — 10 DROP OFF NEXT TO VILLA 4, TURN LEFT INTO AND ALONG NOR 30 MARTSKI DR— PICK UP AND D	W ROUTE AS PER 1.4 ABOVE UP TO R620 AT ST M CRESC., NOLANGENI RD 5 — 84, FAIRWAY 1— 17 ONG MARINE DR, TURN RIGHT INTO AND ALONG 4 DGE RD, TURN LEFT INTO AND ALONG PIONEER F INTO AND ALONG R620 PICK UP AND DROP OFF INTO AND ALONG R610 NTO FIR AVE 10, TURN LEFT INTO AND ALONG FLAMBOYANT AVE — PICF D ALONG ALEXANDER AVE PICK UP AND DROP OF RALLY RD 36 —42 PICK UP AND DROP OFF EN RO SSEVELDT ST, TURN LEFT INTO AND ALONG VAN 3 LAWENSKI DR, TURN LEFT INTO AND ALONG VAN 3 LAWENSKI DR, TURN LEFT INTO AND ALONG US MOB OP OFF AT SEASLOPES TURN RIGHT INT INN LEFT INTO AND ALONG STURTGI GE OF HAPPINESS — OR TURN RIGHT INTO AND 1 DR 26, TURN LEFT INTO AND ALONG STURTGI GE OF HAPPINESS — OR TURN RIGHT INTO AND IND ROT OFF NEXT TO SHOPRITE — TURN RIGHT INT NORO OFF NEXT TO SHOPRITE — TURN RIGHT INT	TO VENICE DR / BERON DR / GRINDEWALD DR OSTEN DR 28, 32 – PICK UP AND DROP OFF AT D /UVONGO DR / D687 — PICK UP AND DROP ALONG R620 — TURN RIGHT INTO AND ALONG I LEFT INTO AND ALONG BAUHANIA AVE 15, K UP AND DROP OFF EN ROUTE TURN LEFT FF EN ROUTE — PROCEED INTO AND ALONG UTE — TURN RIGHT INTO AND ALONG PIET NIEKERK ST, TURN RIGHT INTO AND ALONG ONARD ST / BERMAN RD, TURN RIGHT INTO OTHA AVE 2 — 26, TURN LEFT INTO AND ALONG WARTSKI DR— PICK UP AND PICKUP AND DROP OFF NEXT OT MARGATE JESSE DR, TURN LEFT INTO AND ALONG ALONG JENKINS, PROCED TO CAMPBELL RD RN RIGHT INTO AND ALONG VALLEY RD, TURN
	RETURN ROUTE			
12.8		MALAKHE TOWNSHIP GENERALLY ALC 33 - 1.5 GAMALAKHE TO SOUTH COAS	DNG THE FORWARD ROUTE IN REVERSE.	
12.0	FORWARD ROU			
	FROM APPROVE ROAD, AT THE 1 ALONG P200, TU PICK UP AND DE	ED TAXI RANK IN GAMALAKHE, TURN L 'RAFFIC CIRCLE, YIELD LEFT, PROCEE JRN RIGHT INTO AND ALONG P55, PRC ROP OFF NEXT TO SOUTH COAST TOY	EFT INTO AND ALONG RAY NKONYENI ROAD, PR D INTO AND ALONG D2125 WHICH BECOMES P48 CCEED WITH P55, TURN RIGHT ONTO ROUND ABO OTA — RETURN AND TURN LEFT ONTO ROUND — DROP OFF ZONE — PICK UP AND DROP OFF AT St	2, PROCEED WITH P482, TURN LEFT INTO AND UT, TURN LEFT TO SOUTH COAST TOYOTA — - ABOUT, TURN RIGHT INTO AND ALONG P55,
	RETURN JOURN	IEY		
40.0			ONG THE FORWARD ROUTE IN REVERSE.	
12.9		82 - 1.6 GAMALAKHE TO SHELLY BEAC	н	
	AT TRAFFIC, CIF ALONG R620 — ZONE.	ED TAXI RANK IN GAMALAKHE TOWNS RCLE YIELD LEFT, PROCEED TO D2125 PICK UP AND DROP OFF NEXT TO ST I	HIP, TURN LEFT INTO AND ALONG RAY NKONYEN WHICH BECOMES P482, PROCEED WITH P482, CI VICHAEL'S — ON — SEA, ABRIE SPIES, ESKOM AN	ROSS P200 ONTO D202, TURN LEFT INTO AND
	RETURN JOURN			
	RETURN TO GA	MALAKHE TOWNSHIP GENERALLY FOL	LOWING THE FORWARD ROUTE IN REVERSE.	

1		4	<u> </u>
M		transport	GAZETTE
		Department:	LGKZNG46-2023-FEB
- 4		Transport	REGION: ALL
	Stall	Province of KwaZulu-Natal	NEGION, ALL
12.10	KZPRERC27406	31 - 1.7 GAMALAKHE TO EXT 3, 7 & 8	
	FORWARD JOUI	RNEY	
	TRAFFIC CIRCLI PROCEED WITH LEFT INTO AND AVE, TURN LEF FLAMBOYANT A	E YIELD LEFT, PROCEED INTO AND ALON P200, TURN LEFT INTO AND ALONG BOB ALONG WARTSKI DR / ROOSEVELDT ST - I INTO AND ALONG ALEXANDER AVENUE VE, AZALEA ST 9, 93, BAUHANIA AVE 15,	TINTO AND ALONG RAY NKONYENI ROAD, PROCEED WITH RAY NKONYENI ROAD, AT 3 D2125 WHICH BECOMES P482, PROCEED WITH P482, TURN RIGHT INTO AND ALONG P200, 3Y LOCK, PROCEED TO SHEPSTONE AVENUE - PICK UP AND DROP OFF EN ROUTE — TURN - PICK UP AND DROP OFF EN ROUTE — TURN RIGHT INTO AND ALONG TEDDER / JELLICOE TURN RIGHT INTO AND ALONG WINGATE AVENUE, TURN RIGHT INTO AND ALONG 'URN LEFT INTO AND ALONG FIR AVE 10, TURN RIGHT INTO AND ALONG BAUHANIA AVE 45, (UP AND DROP OFF EN ROUTE — TURN LEFT TO KWAMASINENGE / EXTENSION 8.
	RETURN ROUTE	1	
	RETURN TO GA	MALAKHE TOWNSHIP GENERALLY ALONG	THE FORWARD ROUTE IN REVERSE.
12.11	KZPRERC27407	78 - 1.1 GAMALAKHE TO MARGATE	
	FORWARD ROU	TE	
	THE TRAFFIC CI BUSHYVALE RD ROUTE TURN LE LEFT INTO AND PROCEED WITH	RCLE YIELD LEFT, PROCEED INTO AND A , TURN LEFT INTO AND ALONG BOBBY LC EFT INTO AND ALONG LOUIS BOTHA AVE, ALONG TEDDER AVE, TURN RIGHT INTO WARTSKI DR PICK UP AND DROP OFF NI	, TURN LEFT INTO AND ALONG RAY NKONYENI RD, PROCEED WITH RAY NKONYENI RD, AT LONG D2125 WHICH BECOMES P482, PROCEED WITH P482, TURN RIGHT INTO AND ALONG CK, TURR RIGHT INTO AND ALONG TEDDER AVE AND BACK PICK UP AND DROP OFF EN TURN RIGHT INTO AND ALONG BOBBY LOCK, TURN RIGHT INTO AND ALONG LINKS RD, TURN ND ALONG ROOSEVELDT ST, PASS SEASLOPE PICK UP AND DROP OFF AT SEASLOPE XT TO MARGATE HOSPITAL AND SHOPRITE CHECKERS - TURN RIGHT INTO AND ALONG XX TO MARGATE HOSPITAL AND SHOPRITE CHECKERS - TURN RIGHT INTO AND ALONG XX N PAY TURN LEFT INTO MARGATE / EMOYENI TAXI RANK.
	RETURN JOURN	IEY	
	RETURN TO GA	MALAKHE TOWNSHIP GENERALLY ALONG	THE FORWARD ROUTE IN REVERSE.
12.12	KZPRERC27408	27 - 1.2 GAMALAKHE TO PORT SHEPSTON	E / SHELLY BEACH
	FORWARD ROU	TE	
	WITH R620 PICK OFF NEXT TO P TURN LEFT INT SHEPSTONE JU	LUP AND DROP OFF ALONG R620 TURN F ORT SHEPSTONE HIGH SCHOOL, PORT S O AND ALONG REYNOLDT ST, TURN LEFT NIOR / SENIOR PRIMARY, SUID NATAL HI	ST MICHAEL'S USING KNOX GORE RD, TURN LEFT INTO AND ALONG MARINE DR, PROCEED IGHT INTO AND ALONG R102, TURN LEFT INTO AND ALONG BAZLEY ST PICK UP AND DROP HEPSTONE HOSPITAL, HIBISCUS HOSPITAL, TURN RIGHT INTO AND ALONG CONNOR ST, INTO AND ALONG DENNIS SHEPSTONE ST PICK UP AND DROP OFF NEXT TO PORT H SCHOOL RETURN AND TURN LEFT INTO AND ALONG RYDER ST PICK UP AND DROP OFF O AND ALONG ESCOMBE ST / NELSON MANDELA DR, TURN RIGHT INTO PORT SHEPSTONE
	RETURN JOURN	IEY	
	RETURN TO GA	MALAKHE TOWNSHIP GENERALLY ALONO	THE FORWARD ROUTE IN REVERSE.
12.13	KZPRERC27408	76 - 1.3 GAMALAKHE TO PORT SHEPSTON	E
	FORWARD ROU	TE	
	EMQOLOMBENI INTO AND ALON LEFT INTO AND	NSANGWINI, MADLALA, OKHALWENI, TH G L1025 AND BACK TO D916, AT THE TRA	IT INTO AND ALONG RAY NKONYENI RD, (D916) PICK UP AND DROP OFF AT LNKULU, AFENI, QINABOUT, MSIKABA, RETURN AND PROCEED INTO AND ALONG D916, TURN LEFT FFIC CIRCLE YIELD LEFT, PROCEED INTO AND ALONG D2125, WHICH BECOMES P482, TURN ROUTE TURN RIGHT INTO AND ALONG N2, TURN LEFT INTO AND ALONG MAIN HARDING RD
	RETURN JOURN	ΙΕΥ	
	RETURN TO GA	MALAKHE TOWNSHIP GENERALLY ALONO	THE FORWARD ROUTE IN REVERSE.
12.14	KZPRERC27409	25 - 1.4 GAMALAKHE TO PORT SHEPSTON	E
	FORWARD ROU	TE	
	PROCEED TO D ROUTE PROCEE HLANGANANI PI LEFT INTO AND NEXT TO JAI HIM BACK PICK UP A AND ALONG DE	2125 WHICH BECOMES P482, PROCEED T ED WITH BUSHYVALE RD, TURN LEFT INT RIMARY / MERLEWOOD PRE- PRIMARY, M ALONG UMZIMKHULU SUGAR MILL RD (P ID AND PORT SHEPSTONE SECONDARY IND DROP OFF NEXT TO PORT SHEPSTO NNIS SHEPSTONE ST - PICK UP AND DRO	I INTO AND ALONG RAY NKONYENI RD (D916), AT THE TRAFFIC CIRCLE YIELD LEFT, O LAMALIA, TURN LEFT INTO AND ALONG BUSHYVALE RD PICK UP AND DROP OFF EN) AND ALONG N2 AND BACK PICK UP AND DROP OFF NEXT TO MERLEWOOD SECONDARY, ARBURG SECONDARY, MARBURG PRIMARY, RA ENGAR PRIMARY, JAI HIND PRIMARY TURN (64), TURN RIGHT INTO AND ALONG PELICAN / ALBERSVILLE RD PICK UP AND DROP OFF PROCEED WITH ALBERSVILLE RD, TURN RIGHT INTO AND ALONG MBANGO VALLEY RD AND VE PRIMARY - TURN RIGHT INTO AND ALONG MEMORIAL / REYNOLDT ST, TURN RIGHT INTO P OFF NEXT TO PORT SHEPSTONE JUNIOR / SENIOR PRIMARY, SUID - NATAL HIGH SCHOOL – ROCEED INTO PORT SHEPSTONE TAXI RANK.
	RETURN JOURN	IEY	
	RETURN TO GA	MALAKHE TOWNSHIP GENERALLY ALONG	THE FORWARD ROUTE IN REVERSE.

		transport Department: Transport Province of KwaZulu-Natal	GAZETTE LGKZNG46-2023-FEB REGION: ALL				
12.15	KZPRERC274097	/4 - 1, 5 GAMALAKHE TO MARGATE / IZOTSHA / IVUI	NGU /ST MICHAELS / SHELLY BEACH				
	FORWARD ROU	ſE					
	NSANGWINI, QIN AT MSIKABA, TU ONTO D21251 / F ALONG R620 / M ALONG R620 / M ALONG P196 PIC SHELLY BEACH INTO AND ALON CHECKERS, MAI TURN RIGHT ON	IABOUT, ESIGEDLENI, KWAXABA, KWAMADLALA US RN RIGHT ONTO P55, TURN RIGHT ONTO R620, PR 4482, TURN LEFT ONTO P200 PICK UP AND DROP O ARINE DR, OR ALTERNATIVELY FROM LZOTSHA PI KI UP AND DROP OFF EN ROUTE TURN RIGHT ONT PICK UP AND DROP OFF OPPOSITE ESKOM, SURF G UPLANDS / ERASMUS RD PICK UP AND DROP OF GATE PRIVATE HOSPITAL - PROCEED ONTO WAR	ND ALONG D916 - PICK UP COMMUTERS AT LNKULU, GUGULETHU, EMQOLOMBENI, BING D916, RETURN AND TURN LEFT INTO AND ALONG L1025 PICK UP COMMUTERS OCEED TO MARGATE / EXT 3, 7 & 8 OR ALTERNATIVELY FROM D916 PROCEED FE NR OUTE TURN RIGHT ONTO R39 / P55 / LZOTSHA RD, TURN RIGHT INTO AND ROCEED WITH P200, TURN RIGHT INTO AND ALONG N2, TURN LEFT INTO AND O R102, TURN LEFT ONTO R620 – PICK UP AND DROP OFF EN ROUTE PROCEED TO BAY, ST MICHAEL'S, LVUNGU, MANABA TURN LEFT ONTO MARINE DR, TURN RIGHT F OPPOSITE OLD PRICE AND PRIDE, MARGATE POLICE STATION, PICK N PAY, TSKI / LAWENSKI DR - TURN LEFT ONTO ROOSEVELDT / TEDDER / JELLICOE AVE, RN LEFT ONTO LOUIS BOTHA AVE, TURN RIGHT ONTO LAWENSKI / WARTSKI DR,				
	RETURN JOURN	EY					
	RETURN TO GAN D2125 AND D916		WARD ROUTE IN REVERSE USING MAINLY R620, R102, P196, P200 AND P482 /				
12.16	KZPRERC274136	6 - 1.1 GAMALAKHE TO PORT SHEPSTONE					
	FORWARD JOUF	RNEY					
	TRAFFIC CIRCLE TURN RIGHT INT L 1025, RETURN UP AND DROP C SKOGHEIM — TI DROP OFF NEXT TURN RIGHT INT WATTLE DR, TUI ALONG DEEP VE HARDING RD)-	FROM APPROVED TAXI RANK IN GAMALAKHE, TURN LEFT INTO AND ALONG RAY NKONYENI ROAD (0916 PROCEED WITH RAY NKONYENI ROAD, AT TRAFFIC CIRCLE, YIELD LEFT, PROCEED INTO AND ALONG D2125 OR ALTERNATIVELY, FROM APPROVED TAXI RANK IN GAMALAKHE TOWNSHIP, TURN RIGHT INTO AND ALONG RAY NKONYENI ROAD, TURN RIGHT INTO AND ALONG RAY NKONYENI ROAD, TURN RIGHT INTO AND ALONG PAY NKONYENI ROAD, TURN LEFT INTO AND ALONG PAYOU PROCEED WITH PAYOU PROFE NEXT TO IZOTSHA, EMNQAMULEZWENI, SKOGHEIM — TURN LEFT INTO AND ALONG PAY — PROCEED WITH P200 — PICK UP AND DROP OFF ALONG P200 EG IZOTSHA, EMNQAMULEZWENI, SKOGHEIM — TURN LEFT INTO AND ALONG PAY — PROCEED WITH P200 — PICK UP AND DROP OFF NEXT TO HLANGANANI PRIMARY — RETURN TO NZ AND TURN LEFT INTO AND ALONG PAY — PROCEED WITH P200 — PICK UP AND DROP OFF NEXT TO MERLEWOOD SECONDARY — PROCEED WITH P20 — PICK UP AND DROP OFF NEXT TO MERLEWOOD PRE-PRIMARY — RETURN TO NZ AND TURN LEFT INTO AND ALONG PAYTLE DR, TURN RIGHT INTO AND ALONG PINE ST — PICK UP AND DROP OFF NEXT TO MERLEWOOD PRIMARY AND MERLEWOOD PRE-PRIMARY — RETURN TO WATTLE DR, TURN RIGHT INTO AND ALONG PINE ST — PICK UP AND DROP OFF NEXT TO MERLEWOOD PRIMARY AND MERLEWOOD PRE-PRIMARY — RETURN TO WATTLE DR, TURN RIGHT INTO AND ALONG PALM DR, NZ, PROCEED TO MARBURG — PICK UP AND DROP OFF REXT TO MERLEWOOD PRIMARY AND MERLEWOOD PRE-PRIMARY — RETURN TO WATTLE DR, TURN LEFT INTO AND ALONG PALM DR, NZ, PROCEED TO MARBURG SECONDARY — RETURN AND TURN LEFT INTO AND ALONG NZ, P196 (MAIN HARDING RD) — PICK UP AND DROP OFF EN ROUTE — PROCEED WITH P196, TURN LEFT INTO AND ALONG SLIPWAY ST, TURN RIGHT INTO PORT SHEPSTONE TAXI RANK					
	RETURN JOURNEY						
	RD TURN RIGHT OFF NEXT TO HI ALONG PINE ST- ALONG WATTLE ALONG P200, TU LL 025 PICK UP AND DROP OFF	INTO AND ALONG N2 — PICK UP AND DROP OFF N ANGANANI PRIMARY — RETURN INTO AND ALONG – PICK UP AND DROP OFF NEXT TO MERLEWOOD DR, PALM DR, N2, AT MARBURG TURN RIGHT INTO IRN RIGHT INTO AND ALONG P482, PROCEED TO D ND DROP OFF ALONG 1.41025 — RETURN AND TU	TO AND ALONG SLIPWAY ST, TURN RIGHT INTO AND ALONG P196 (MAIN HARDING EXT TO MERLEWOOD SECONDARY — PROCEED WITH N2 — PICK UP AND DROP N2, TURN LEFT INTO AND ALONG PALM DR, WATTLE OR, TURR NIGHT INTO AND PRIMARY AND MERLEWOOD PRE — PRIMARY, RETURN AND TURN LEFT INTO AND AND ALONG P200 — PICK UP AND DROP OFF ALONG P200 — PROCEED INTO AND 2125 / RAY NKONYENI ROAD, TURN RIGHT INTO AND ALONG LL 025, PROCEED WITH RN RIGHT INTO AND ALONG D916, TURN LEFT INTO AND ALONG DL 029, — PICK UP ND ALONG D916, TURN RIGHT INTO AND ALONG A2413, A2410, A2409, A2408, A2407				
12.17	KZPRERC274136	6/1 - 1.1 GAMALAKHE TO PORT SHEPSTONE					
	ALTERNATE RO	JTE 1					
	CRESTON COLL TURN RIGHT INT RETURN INTO A AND ALONG DEN SHEPSTONE ST LEFT INTO AND	EGE — PICK UP AND DROP OFF ALONG D440 — TU O AND ALONG RI 02, TURN LEFT INTO AND ALONG ND ALONG BAZLEY ST — TURN RIGHT INTO AND A NIS SHEPSTONE ST — PICK UP AND DROP OFF N TURN LEFT INTO AND ALONG VOORTREKKER ST	PER 1.1 ABOVE UP TO SKOGHEIM, TURN RIGHT INTO AND ALONG D440 TO RN LEFT INTO AND ALONG MARINE DR PICK UP AND DROP OFF ALONG R620 — BAZLEY ST – PICK UP AND DROP OFF NEXT TO PORT SHEPSTONE HOSPITAL — .ONG CONNOR ST, TURN LEFT INTO AND ALONG REYNOLDT ST, TURN LEFT INTO EXT TO PORT SHEPSTONE JUNIOR / SENIOR PRIMARY — PROCEED WITH DENNIS — PICK UP AND DROP NEXT TO SUID — NATAL HIGH SCHOOL —RETURN AND TURN AND ALONG RYDER ST — PICK UP AND DROP OFF NEXT TO SHOPRITE AND TOTAL				
	RETURN JOURN	RETURN JOURNEY					
		ALAKHE TOWNSHIP GENERALLY ALONG THE FOR	WARD ROUTE IN REVERSE.				
12.18		6/2 - 1.1 GAMALAKHE TO PORT SHEPSTONE					
		ALTERNATE ROUTE 2					
	WHITE CITY — P EN ROUTE — RE HIND AND PORT	FROM APPROVED TAXI RANK IN GAMALAKHE, FOLLOW ROUTE AS PER 1.1 ABOVE UP TO MARBURG, PROCEED INTO AND ALONG P464, PROCEED TO WHITE CITY — PICK UP AND DROP OFF NEXT TO COVENANT CHURCH — PROCEED INTO AND ALONG STRELITZIARD ST — PICK UP AND DROP OFF EN ROUTE — RETURN TO WHITE CITY, CROSS P464 AND JOIN PELICAN ST, TURN RIGHT ONTO ALBERSVILLE RD — PICK UP AND DROP OFF NEXT JAI HIND AND PORT SHEPSTONE SECONDARY — PROCEED WITH ALBERSVILLE RD, TURN RIGHT ONTO ALDALONG MEMORIAL / REYNOLDT ST, TURN RIGHT INTO AND ALONG RYDER ST INTO PORT SHEPSTONE TAXI RANK					
	OR						
	ALTERNATIVELY						
	PICK UP AND DF	OP OFF EN ROUTE - PROCEED WITH DL 014 AND	PER 1.1 ABOVE UP TO SKOGHEIM, TURN LEFT INTO AND ALONG D247, DL 014 — TURN RIGHT INTO AND ALONG N2 — PICK UP AND DROP OFF EN ROUTE — TURN AY ST, TURN RIGHT INTO PORT SHEPSTONE TAXI RANK.				
	RETURN JOURN	EY					
	RETURN TO GAN	ALAKHE TOWNSHIP GENERALLY ALONG THE FOR	WARD ROUTE IN REVERSE.				

	transport Department: Transport Province of KwaZulu-Natal	GAZETTE LGKZNG46-2023-FEB REGION: ALL
12.19	KZPRERC2741366/3 - 1.1 GAMALAKHE TO PORT SHEPSTONE	
	ALTERNATE ROUTE 3	
	TO SOUTH COAST TOYOTA — RETÜRN ONTO ROUND — ABOUT, TU LEFT INTO AND ALONG R820, TURN LEFT INTO AND ALONG UMDON - TURN LEFT INTO AND ALONG ENTERPROSE / LALA RD, TURN RIG NEXT TO RADIO SUNNY SOUTH, UGU MUNICIPALITY DISASTER MAI	ROUTE AS PER 1.1 ABOVE UP TO IZOTSHA, BOUT, TURN LEFT ONTO SOUTH COAST TOYOTA — PICK UP AND DROP OFF NEXT IRN RIGHT INTO AND ALONG P55 — PICK UP AND DROP OFF EN ROUTE — TURN II ST / HAAKON ST / SANDDUNE LN AND BACK PICK UP AND DROP OFFEN ROUTE IHT INTO AND ALONG RANGE RD, LALA RD, ALESUND RD PICK UP AND DROP OFF VAGEMENT CENTRE PROCEED WITH N2, TURN LEFT INTO AND ALONG QUARRY STONE ST, TURN LEFT INTO AND ALONG RYDER ST, PROCEED INTO PORT
	OR	
	ALTERNATIVELY	
	OFF ALONG LL 025 - TURN RIGHT INTO AND ALONG P55, PROCEE	YER 1.1 UP TO D916, TURN RIGHT INTO AND ALONG LL 025 — PICK UP AND DROP D WITH P55 AND TURN LEFT INTO AND ALONG P200, TURN RIGHT INTO AND ALONG LONG MAIN HARDING RD — PICK UP AND DROP OFF ALONG P 196, TURN LEFT NE TAXI RANK.
	RETURN JOURNEY	
	FROM APPROVED TAXI RANK IN PORT SHEPSTONE RETURN TO GA	MALAKHE TOWNSHIP GENERALLY ALONG THE FORWARD ROUTE IN REVERSE.
12.20	KZPRERC2741366/4 - 1.1 GAMALAKHE TO PORT SHEPSTONE	
	ALTERNATE ROUTE 4	
	INTO AND ALONG ROBIN RD / STRELITZIA RD / JACARANDA RD, PR AND DROP OFF ALONG R620 - TURN LEFT INTO AND ALONG LENA F AND ALONG SEAWARD LN 57, KING HARON RD 5, R620, R102 —PICI INTO AND ALONG ABINGDON ST — PICK UP AND DROP OFF NEXT INTO AND ALONG OLD DURBAN RD OR MGAZI AVENUE, PROCEED AND ALONG MKHUHWA RD / MDONI RD, TURN RIGHT INTO AND ALONG COMMERCIAL RD, PROCEED AND TURN LEFT INT R102, TURN RIGHT INTO AND ALONG AIKEN ST — PICK UP AND DROP OFF ALONG PALA AND ALONG AIKEN ST — PICK UP AND DROP OFF ALONG P464 — PROCEED WITH P464, TUR	PER 1.1 ABOVE UP TO IZOTSHA, TURN RIGHT INTO AND ALONG P55, TURN LEFT OCCEED INTO AND ALONG STOTT ST, TURN LEFT INTO AND ALONG R820 — PICK UP RD / HARRISON DR, TURN LEFT INTO AND ALONG UMDONI RD 7, TURN RIGHT INTO \langle UP AND DROP OFF NEXT TO PORT SHEPSTONE COUNTRY CLUB — TURN RIGHT INTO TO SPAR SUPERMARKET AND ALONG ABINGON ST. RETURN AND TURN RIGHT TO PARK RD OR TURN LEFT INTO AND ALONG MICHWOOD RD, TURN RIGHT INTO .ONG RETHMAN DR, R102 OR FROM RETHMAN DR. PROCEED AND TURN RIGHT IO O AND ALONG R102 — PICK UP AND DROP OFF ALONG R102 — PROCEED WITH DP OFF ALONG ALONG SHOOTER'S HILL — IL LEFT ONTO PELICAN ST, TURN RIGHT INTO AND ALONG ALONG SHOOTER'S HILL — IL LEFT ONTO PELICAN ST, TURN RIGHT INTO AND ALONG NELSON MANDELA DR / IEMORIAL / REYNOLDT ST, TURN RIGHT INTO AND ALONG NELSON MANDELA DR /
	RETURN JOURNEY	
	FROM PORT SHEPSTONE TAXI RANK RETURN TO GAMALAKHE TOW	VNSHIP GENERALLY ALONG THE FORWARD ROUTE IN REVERSE.
12.21	KZPRERC2741366/5 - 1.1 GAMALAKHE TO PORT SHEPSTONE	
	ALTERNATE ROUTE 5	
	PROCEED WITH P55, TURN LEFT INTO AND ALONG R61, EXIT FREE P196, TURN LEFT INTO AND ALONG PROTEA ST, CROSS P464, PRO TURN LEFT INTO AND ALONG OCEAN VIEW TO RA ENGAR PRIMARY ALONG CRESCENT ST, CROSS P464, TURN LEFT INTO AND ALONG	ROUTE AS PER 1.1 ABOVE UP TO IZOTSHA, TURN RIGHT INTO AND ALONG P55, WAY AT MARBURG, TURN LEFT INTO AND ALONG N2, TURN LEFT INTO AND ALONG CEED INTO AND ALONG DAIRY ST, TURN RIGHT INTO AND ALONG FRIESLAND DR, (— PICK UP AND DROP OFF EN ROUTE — RETURN AND TURN LEFT INTO AND DEEP VALE RD / ANDREASON ST — PICK UP AND DROP OFF ALONG ANDREASON (/ P196 / MANDELA EXTENSION AND RYDER ST INTO PORT SHEPSTONE TAXI RANK.
	RETURN JOURNEY	
	RETURN TO GAMALAKHE TOWNSHIP GENERALLY ALONG THE FOR	WARD ROUTE IN REVERSE.
12.22	KZPRERC2742493 - 1.4 GAMALAKHE TO MARGATE	
	ALTERNATE ROUTE 1	
	FORWARD JOURNEY	
	TURN LEFT INTO AND ALONG D916 — PICK UP AND DROP OFF AT C KWAMADLALA — TURN RIGHT INTO AND ALONG A2407, A2408, A240 INTO AND ALONG LIO25 — PICK UP AND DROP OFF EN ROUTE PRC ALONG R620, TURN LEFT INTO AND ALONG MARINE DR — TURN RI TO PAVILLION AND MARGATE POLICE STATION — TURN LEFT INTO FROM APPROVED TAXI RANK IN GAMALAKHE, FOLLOW ROUTE AS BUCKINGHAM RD, TURN LEFT INTO AND ALONG MITCHELL / GREY /	PER 1.4 ABOVE UP TO D916, TURN LEFT INTO AND ALONG D1089, RETURN AND SUGULETHU, SANGWENI, OKHALWENI, ENSANGWINI,EMQOLOMBENI, AND 19, A2410 AND A2413, RETURN AND PROCEED INTO AND ALONG D916, TURN LEFT CEED AND TURN RIGHT INTO AND ALONG P55, R620 PICK UP AND DROP OFF GHT INTO AND ALONG UPLANDS / ERASMUS ST— PICK UP AND DROP OFF NITO AND ALONG UPLANDS / ERASMUS ST— PICK UP AND DROP OFF NEXT AND ALONG R620, TURN LEFT INTO EMOYENI TAXI RANK OR ALTERNATIVELY PER 1.4 ABOVE UP TO P55 (SOUTH COAST MALL), TURN RIGHT INTO AND ALONG (QUEEN ST, TURN RIGHT INTO AND ALONG BUGLE RD, TURN LEFT INTO AND A IND DROP OFF ALONG R620 PROCEED WITH R620, TURN LEFT INTO EMOYENI TAXI
I	RETURN JOURNEY	

		transport Department: Transport Province of KwaZulu-Natal		GAZETTE LGKZNG46-2023-FEB REGION: ALL
12.23	KZPRERC27424	93/2 - 1.4 GAMALAKHE TO MARGATE		
	ALTERNATE RO	UTE 3		
	FORWARD JOUI	RNEY		
	LEFT INTO AND PICK UP AND DI AND ALONG BO LEFT INTO AND SEASLOPE, MAND ALONG STEYNS RIGHT INTO ANI INTO AND ALON TURN LEFT INTO 29, RIDGE RD 9, R620 — PICK UF	ALONG WINGATE AVE, TURN RIGHT INTO / ROP OFF EN ROUTE — TURN LEFT INTO AN NZAIER ST 20, TURN RIGHT INTO AND ALO ALONG LOUIS BOTHA 8 TO LEONARD RD 5 RGATE SPORTS SCHOOL — TURN LEFT INT RCOURT ST, TURN LEFT INTO AND ALONG 5 RD, PROCEED TO MOURANTE RD, TURN FD D ALONG WARTSKI / LAWENSKI DR 63, TUR IG TURNBULL RD — PICK UP AND DROP OF O AND ALONG MARTNE DR OR ALTERNATIV 1, TURN LEFT INTO AND ALONG CHURCHII 2 AND DROP OFF NEXT TO PICK N PAY — T	AND ALONG ALEXANDER AVE, TURN RIGHT I ID ALONG PETER RD, TURN RIGHT INTO ANE NG FREDERICK RD 79, 49, 26, TURN LEFT INTO 3, TURN LEFT INTO AND ALONG SHEPSTONE 0 AND ALONG LAWENSKI DR, TURN RIGHT I KRUGER RD, TURN LEFT INTO AND ALONG I RIGHT INTO AND ALONG HARCOURT ST, TUR N RIGHT INTO AND ALONG WINDSOR AVE 1 F EN ROUTE — CROSS R620 AND JOIN NATI ELY TURN LEFT INTO AND ALONG ERA' L RD 60, TURN LEFT INTO AND ALONG MESTE LL RD 60, TURN LEFT INTO AND ALONG REST	INTO AND ALONG O'RELLY RD, TURN LEFT INTO BROWN'S RD, AND BACK TURN RIGHT INTO AND IN RIGHT INTO AND ALONG O'REILLY RD, TURN TO ELGIN PL. CARILSE CRESC, TURN RIGHT
	RETURN ROUTE	<u> </u>		
42.04			RD ROUTE IN REVERSE.	
12.24	-	93/3 - 1.4 GAMALAKHE TO MARGATE		
	ALTERNATE RO			
	FORWARD JOUI			
	INTO AND ALON PROCEED WITH LOCK, TURN LE ONTO QUARRY R620 — PICK UF UPLANDS / ERA PICK UP AND DF RETURN JOURN	IG P520, TURN RIGHT INTO AND ALONG D3 I MZOBE RD, TURN LEFT INTO AND ALONG FT ONTO LINKS RD / TEDDER AVE, PROCEL RD — PICK UP AND DROP OFF AT EXTENS 2 AND DROP OFF ALONG R620 - TURN LEFT SMUS RD — PICK UP AND DROP OFF NEXT ROP OFF NEXT TO PICK N PAY — TURN LEI IEY	37, PROCEED TO MZOBE RD — PICK UP AND D337 / P520, TURN RIGHT INTO AND ALONG ED AND TURN LEFT ONTO ALEXANDER AVE, ION 8 — RETURN AND TURN LEFT INTO AND INTO AND ALONG MARINE DR— PICK UP AN TO PAVILLION AND MARGATE POLICE STAT T INTO EMOYENI TAXI RANK.	P200, TURN LEFT INTO AND ALONG BOBBY TURN RIGHT ONTO WINGATE AVE, TURN LEFT ALONG SEASLOPE RD, TURN RIGHT ONTO ND DROP OFF EN ROUTE — TURN RIGHT ONTO TION — TURN LEFT INTO AND ALONG R620 —
12.25		T 3 & 7, KWANOSITHA AND GAMALAKHE GE 93/4 - 1.4 GAMALAKHE TO MARGATE	NERALLY ALONG THE FORWARD ROUTE IN	REVERSE.
12.20	ALTERNATE RO			
	FORWARD JOURNEY FROM GAMALAKHE TAXI RANK, FOLLOW ROUTE AS PER 1.4 UP TO LAMALIA, TURN RIGHT ONTO AND ALONG P200, PICK UP AND DROP OFF N LUSTRE PLATING, EZINSIMBINI, AND CHRISTIAN COLLEGE TURN LEFT INTO AND ALONG PIONEER RD / TOMLEY RD / KEMBLE RD, PROCEED T PIONEER RD, TURN LEFT INTO AND ALONG JULIA RD, TURN RIGHT INTO AND ALONG CHARLES ADAMS RD, TURN LEFT INTO AND ALONG GJOH CRANE RD, TURN LEFT INTO AND ALONG CAPTAIN DAVIES RD, TURN RIGHT INTO AND ALONG CHARLES ADAMS RD, TURN LEFT INTO AND ALONG GJOH SETTLERS RD, RETURN TO CAPTAIN DAVIES RD, TURN RIGHT INTO AND ALONG JOHN CAVE RD — PICK UP AND DROP OFF EN ROUTE — PRO TO CHIDDINGSTONE RD, RETURN TO PIONEER RD, TURN LEFT INTO AND ALONG P35 - PICK UP AND DROP OFF EN ROUTE – PROCEED AND TL RIGHT INTO AND ALONG P200, TURN LEFT INTO AND ALONG R620 / MARINE DR. PROCEED TO MARGATE TAXI RANK.			
	RETURN JOURN	IEY		
42.00		MALAKHE GENERALLY ALONG THE FORWA		
12.26		91 - 1.2 GAMALAKHE TO PORT SHEPSTONE		
	FORWARD JOUI			
	ROUTE PROCEL AND ALONG QU AND DROP OFF FREEWAY AT M TURN RIGHT IN' ALONG WINGAT AND DROP OFF MIDDLE SCHOO WARTSKI DR — OFF NEXT TO M ROUTE – TURN OFF NEXT TO S — PROCEED WI AND DROP OFF	ED TO MZOBE RD, TURN LEFT INTO AND AL ARRY RD (EXTENSION 8) — PICK UP AND I EN ROUTE — RETURN AND PROCEED WIT ARBURG, TURN LEFT INTO AND ALONG N2 TO PORT SHEPSTONE TAXI RANK OR ALTE E AVENUE, TURN LEFT INTO AND ALONG A EN ROUTE — TURN LEFT INTO AND ALONG LOUIS B PICK UP AND DROP OFF NEXT TO SEASIO JARGATE POLICE STATION AND PAVILLION IRIGHT INTO AND ALONG R620 — PICK UP OUTH COAST TOYOTA — RETURN AND TUI ITH P55, TURN LEFT INTO AND ALONG R620 NEXT TO PICK N PAY — TURN LEFT INTO	ONG D337, P520, P200, TURN RIGHT INTO AN DROP OFF EN ROUTE — RETURN AND TURN H QUARRY RD, TURN LEFT INTO AND ALONG P196 — PICK UP AND DROP OFF ALONG P1 RNATIVELY FOLLOW ROUTE AS PER 1.2 ABG LEXANDER AVENUE, TURN RIGHT INTO AND 3 ROOSEVELDT ST / CHRISTOPHER ST / LIOI OTHA AVENUE, TURN RIGHT INTO AND ALON PE, MARGATE HOSPITAL, CHECKERS — PRC - TURN LEFT INTO AND ALONG UPLANDS RI AND DROP OFF ALONG R620 — TURN LEFT RN RIGHT INTO AND ALONG P55 — PICK UP .) — PICK UP AND DROP OFF ALONG R620 —	NG WARTSKI / LAWENSKI DR, PROCEED WITH DCEED TO ERASMUS ST — PICK UP AND DROP D, MARINE DR— PICK UP AND DROP OFF EN INTO AND ALONG P55 — PICK UP AND DROP AND DROP OFF NEXT TO SOUTH COAST MALL TURN RIGHT INTO AND ALONG R102 — PICK UP

		transport Department: Transport Province of KwaZulu-Natal	GAZETTE LGKZNG46-2023-FEB REGION: ALL
1			-
12.27	-	38 - 1.3 GAMALAKHE TO PORT SHEPSTON	E
	PROCEED TO D AVENUE / QUAR JOIN R61, EXIT I —TURN LEFT IN GAMALAKHE, FG ALONG ALEXAM AVENUE — TURI / WARTSKI DR— DROP OFF NEX' SHOPRITE, PRIC DR — TURN RIG DR = TURN RIG	ED TAXI RANK IN GAMALAKHE, TURN LEF 2125 WHICH BECOMES P482, PROCEED T IRY RD — PICK UP AND DROP OFF AT EX FREEWAY AT MARBURG, TURN LEFT INTT TO AND ALONG SLIPWAY RD TURN RIGH DLLOW ROUTE AS PER 1.3 ABOVE UP TO DER AVENUE, TURN RIGHT INTO AND AL N RIGHT INTO AND ALONG LINKS RD, TUF PICK UP AND DROP OFF AT SEASLOP? TO MARGATE POLICE STATION / PAVILI 2E AND PRIDE — TURN LEFT INTO AND A HT INTO AND ALONG R620, PROCEED WI BIRD PARK, UVONGO, ST MICHAEL - ON - RN LEFT ONTO ROUND ABOUT, TURN P55, TURN LEFT INTO AND ALONG R620 G BAZLEY ST — PICK UP AND DROP OFF ALONG BAZLEY S	INTO AND ALONG RAY NKONYENI ROAD, PROCEED TO TRAFFIC CIRCLE, YIELD LEFT, D LAMALIA, TURN RIGHT INTO AND ALONG P200, TURN LEFT INTO AND ALONG WINGATE ENSION 8 — RETURN AND TURN LEFT INTO AND ALONG WINGATE AVENUE / SEASLOPE RD, AND ALONG NZ, TURN RIGHT INTO AND ALONG P196 — PICK UP AND DROP OFF EN ROUTE INTO PORT SHEPSTONE TAXI RANK OR ALTERNATIVELY FROM APPROVED TAXI RANK IN DUARRY RD, TURN RIGHT INTO AND ALONG WINGATE AVENUE, TURN LEFT INTO AND ALONG NZ, TURN RIGHT INTO AND ALONG WINGATE AVENUE, TURN LEFT INTO AND MID DECT SHEPSTONE TAXI RANK OR ALTERNATIVELY FROM APPROVED TAXI RANK IN DUARRY RD, TURN RIGHT INTO AND ALONG WINGATE AVENUE, TURN LEFT INTO AND NI DET INTO AND ALONG BOBBY LOCK. LOUIS BOTHA AVENUE, TURN RIGHT INTO LAWENSKI MARGATE HOSPITAL / CHECKERS — PROCEED INTO AND ALONG ERASMUS RD PICK UP AND NM - TURN LEFT INTO AND ALONG UPLANDS RD — PICK UP AND DROP OFF NEXT TO ONG MARINE DR, PROCEED WITH MARINE DR — PICK UP AND DROP OFF ALONG MARINE TH R620 PICK UP AND DROP OFF ALONG R620 IE CROSSROADS, SPAR SUPERMARKET, - SEA, ABRIE SPIES, ESKOM, SHELLY BEACH, PROCEED WITH R620, TURN LEFT INTO AND TO SOUTH COAST TOYOTA — PICK UP AND DROP OFF NEXT TO SOUTH COAST TOYOTA — - PICK UP AND DROP OFF ALONG R620 — TURN RIGHT INTO AND ALONG R102, TURN LEFT INTO AND ALONG P55 — PICK UP AND DROP OFF NEXT TO SOUTH COAST MALL — - PICK UP AND DROP OFF ALONG R620 — TURN RIGHT INTO AND ALONG R102, TURN LEFT INTO AND ALONG CONNOR / MC ARTHUR ST, TURN RIGHT INTO AND ALONG ' — TURN LEFT INTO AND ALONG CONNOR / MC ARTHUR ST, TURN RIGHT INTO AND ALONG //DER ST — PICK UP AND DROP OFF NEXT TO SOUTH COAST MALL - TURN LEFT INTO AND ALONG CONNOR / MC ARTHUR ST, TURN RIGHT INTO AND ALONG //DER ST — PICK UP AND DROP OFF NEXT TO SHOPRITE AND TOTAL GARAGE PROCEED
12.28		36 - 1.4 GAMALAKHE TO MARGATE	
	FORWARD JOUI	RNEY	
	UP AND DROP O INTO AND ALON ALONG MARINE TO PAVILLION / TAXI RANK	DFF EN ROUTE — RETURN AND LEFT INT IG D202, TURN RIGHT INTO AND ALONG F DR— PICK UP AND DROP OFF EN ROUTI MARGATE POLICE STATION — -PICK UP /	T INTO AND ALONG RAY NKONYENI RD, L1025 — PICK AND ALONG D2125, TURN LEFT INTO AND ALONG D2125, PROCEED TO P482, PROCEED 520, PROCEED WITH R620 — PICK UP AND DROP OFF ALONG R620 —TURN LEFT INTO AND — TURN RIGHT INTO AND ALONG UPLANDS / ERASMUS ST PICK UP AND DROP OFF NEXT ND DROP OFF NEXT TO PICK N PAY - TURN LEFT INTO AND ALONG R620 INTO MARGATE
	RETURN JOURN		
12.29		MALAKHE TOWNSHIP GENERALLY ALON 34 - 1.8 GAMALAKHE TO MARGATE BY WA	
12.29			TOP FORT SHEPSTONE
	P200 — PICK UP ONTO MARINE E P196/ MAIN HAR ONTO RYDER S BAZLEY ST - PIC PICK UP & DROU OPPOSITE ZEBF RIGHT ONTO P5 MOTORS ETC - SOUTH COAST & DROP OFF AT ENKONGWENT, RD, PROCENC, TO ALEX&ER RI COMMUTERS A' AVE 10 — PICK FLAMBOYANT A TURN RIGHT ON PICK UP & DROU	ED TAXI RANK IN GAMALAKHE TOWNSHIF & DROP OFF AT IZOTSHA, EMNQAMULE DR TO PORT SHEPSTONE) SKOGHEIM - T IDING RD/ NELSON M&ELA DR - PICK UP & TREET, TURN RIGHT ONTO DENNIS SHEF XUP & DROP OFF OPPOSITE OGWINI W. POFF OPPOSITE BATTERY CENTRE - RE' A, UGU REGIONAL OFFICE, NASH SERVI IS, TURN LEFT ONTO ROUND - ABOUT, PICK VELY BEACH, OPPOSITE ESKOM, SUF TURN LEFT ONTO MARINE DR PICK UP & DNTO WARTSKI/ LAWENSKI DR, TURN LEF O, TURN RIGHT ONTO WINGATE AVE/ SEA TKWAMASINENGE SETTLEMENT - RETU VE 3, WATTLE RD, FIR AVE, TURN RIGHT VE 3, WATTLE RD, FIR AVE, TURN RIGHT TO JELLICO / TEDDER ST, TURN LEFT (D POFF OPPOSITE MARGATE MIDDLE SCH	
12.30	KZPRERC27430	32 - 1.6 GAMALAKHE TO PORT SHEPSTON	E
	FROM MARGATI RIGHT ONTO UF WARTSKI DRIVE AVE, TURN LEFT LEFT INTO & ALL QUARRY RD, TL AVE TURN RIGH ALONG TEDDEF SEASLOPES, MJ DR TURN RIGHT DROP NEXT TO CONNOR ST, TL SHEPSTONE JU	ED TAXI RANK IN GAMALAKHE, MARGATE E, MARGATE - GAMALAKHE TAXI ASSOCI, 24.85 / ERASMUS RD - PICK UP COMMUTE - PICK UP & DROP OFF NEXT TO PICK N INTO & ALONG ALEX&ER AVE - PICK UP ONG QUARRY RD, PROCEED TO EXT 8 PI IRN RIGHT INTO & ALONG WINGATE AVE, IRN RIGHT INTO & ALONG WINGATE AVE, TINTO & ALONG LOUIS BOTHA AVE, TUF & AVE, TURN RIGHT INTO & ALONG ROOS ARGATE HOSPITAL, SHOPRITE, PROCEEL INTO & ALONG RÉ20 - PICK UP & DROP (PORT SHEPSTONE HIGH SCHOOL, PORT IRN LEFT INTO & ALONG REYNOLDT ST, INOR / SENIOR PRIMARY / SUID NATAL HI	GAMALAKHE TAXIS PROCEED TO MARGATE USING ANY APPROVED ROUTE TO MARGATE & TION'S TAXIS, PICK UP PASSENGERS FROM MARGATE TOWN USING MARINE DR, TURN 83 OPPOSITE PRICE & PRIDE, SHOPRITE, MARGATE POLICE STATION, PROCEED TO 74Y, - TURN LEFT ONTO ROOSEVELDT ST, TURN RIGHT INTO & ALONG TEDDER' JELLICOE & DROP OFF EN ROUTE - TURN RIGHT INTO & ALONG SEASLOPES / WINGATE AVE, TURN XKUP & DROP OFF BEYOND / AT OR NEAR THE TESTING GROUND, RETURN STILL USING TURN LEFT INTO & ALONG ALEX&ER AVE, TURN RIGHT INTO & ALONG JELLICOE / TEDDER N RIGHT INTO & ALONG ALEX&ER AVE, TURN RIGHT INTO & ALONG JELLICOE / TEDDER N RIGHT INTO & ALONG BOBBY LOCK, TURN RIGHT ONTO LINKS RD, TURN LEFT INTO & VELDT ST, PROCEED INTO & ALONG WARTSKI DR PICK UP & DROP OFF NEXT TO TO ERASMUS ST, TURN LEFT INTO & ALONG UPL&S RD TURN LEFT INTO & ALONG MARINE FF ALONG R620 TURN RIGHT ONTO R102, TURN LEFT INTO & ALONG BAZLEY ST PICK UP & SHEPSTONE / HIBISCUS HOSPITAL, UGU WARTSKI DR ST, UP A DROP OFF OPPOSITE PORT GH SCHOOL RETURN TO DENNIS SHEPSTONE ST PICK UP & DROP OFF OPPOSITE PORT GH SCHOOL RETURN TO DENNIS SHEPSTONE ST. TURN LEFT INTO & ALONG RYDER ST, DR, TURN RIGHT INTO PORT SHEPSTONE TAXI RANK.

		transport Department: Transport Province of KwaZulu-Natal		GAZETTE LGKZNG46-2023-FEB REGION: ALL	
1)	Application Nun	nber: APP0150554	2)	Gazette Number: LGKZNG46-2023-FEB	
3)	Applicant: MR K ID NO. 74070456 Association: BE		4)	Applicant Address: P.O BOX397 BERGVILLE 3350	
5)	Existing Licence ID NO. NOT APF	e Holder: NOT APPLICABLE LICABLE	6)	Existing Licence Holder Address: NOT APPLICABLE	
7)	Type of applicat	ion: NEW OPERATING LICENCE	8)	Operating Licence Number: NOTAVAILABLE	
9)	Vehicle Type: M	INIBUS	10)	1 X 15 (SEATED) + 0 (STANDING)	
11)	Region: UTHUK	ELA			
12.1	2202F72202ER00047602 - ZWELISHA- BERGVILLE FROM ZWELISHA TAXI RANK, STRAIGHT WITH P288, TURN RIGHT TO A32886 TO RESERVE B AND RETURN, JOIN D1378, TURN RIGHT TO D1379 AND JOIN P288, TURN RIGHT TO P340, TURN LEFT TO KINGSWAY, TURN RIGHT TO TATHAM, TURN LEFT TO WEST STREET, LEFT TO BERGVILLE TAXI RANK, DIRECT AND RETURN ON THE SAME ROUTE.				

		transport Department: Transport Province of KwaZulu-Natal		GAZETTE LGKZNG46-2023-FEB REGION: ALL		
	Anniisstian Nur					
1) 3)	Applicant: M SH ID NO. 0103115		2) 4)	Gazette Number: LGKZNG46-2023-FEB Applicant Address: P.O BOX 30802 HIBBERDENE		
5)	Existing Licence ID NO. NOT APP	B Holder: NOT APPLICABLE	6)	4186 Existing Licence Holder Address: NOT APPLICABLE		
7)	Type of applicat	ion: NEW OPERATING LICENCE	8)	Operating Licence Number: NOTAVAILABLE		
9)	Vehicle Type: M	INIBUS	10)	1 X 15 (SEATED) + 0 (STANDING)		
11)	Region: UGU-O	GWINI				
12.1	22066V2206LS10	0056319 - UMZINTO TO QOLOQOLO				
	FROM APPROVE	ED TAXI RANK LOAD AND PROCEED WITH P1	97 AND PROCEED WITH	I P75 TO QOLOQOLO LOCATION.		
12.2	22067A2206LS10	0056323 - PORT SHEPSTONE TO QOLOQOLO				
	FROM APPROVE	ED TAXI RANK LOAD AND PROCEED WITH R1	02 PROCEED SPOFU R	DAD TO LELLAS DRIFT 5 TO QOLOQOLO LOCATION.		
12.3	2206LS22066V10	0056333 - NOMOYI TO UMZINTO				
			55 TO LELLOS DRIFT 5	PROCEED WITH D955 TO HELLOS TO UMZINTO TAXI RANK.		
12.4	2206LS2206LS00056318 - EMADUNGENI TO DURBAN. FROM EMADUNGENI PICK UP PROCEED WITHI UMGAI ROAD PICK UP PROCEED WITH ROAD P75 PICK UP PROCEED WITH ROAD P197 VIA UMZINTO TAXI RANK DROP OFF ONLY PROCEED WITH P22 PROCEED WITH P23 ROAD VIA SCOTBURGH DROP OFF ONLY PROCEED WITH N2 FREEWAY VIA ISIPINGO THROUGH JOYNER ROAD PROCEED WITH M35 DROP OFF ONLY PROCEED WITH M35 DROP OFF ONLY PROCEED WITH PROSPECTON ROAD BACK TO N2 FREEWAY PROCEED WITH M4 FREEWAY TO WARWICK AVENUE IN DURBAN RANK DROP OFF ANL LOAD BACK TO EMADUNGENI.					
12.5		0056320 - DURBAN TO QOLOQOLO.		ADAM RAINE DROF OFF AND LOAD BACK TO LIVIADONGLINI.		
	FROM APPROVE TAXI RANK LOAD AND PROCEED WITH M4 PROCEED WITH N2 SOUTH AND PROCEED WITH P197 TO P75 AND QOLOQOLO GET TO LOCATION.					
12.6	2206LS2206LS00	0056322 - TURTON TO QOLOQOLO.				
	FROM APPROVE	ED TAXI RANK LOAD AND PROCEED TO SPOP	FU ROAD PROCEED WIT	TH LELLOS DRIFT 5 TO QOLOQOLO LOCATION.		
12.7	FROM APPROVE			V4 PROCEED N2 SOUTH AND PROCEED WITH P197 TO P75 AND		
40.0		LELLOS DRIFT 5 TO D955 TO NOMOYI LOCA	TION.			
12.8	FROM APPROVE	1056325 - DURBAN TO EMADUNGENI ED TAXI RANK LOAD AND PROCEED WITH M4 ROAD TO MADUNGENI AREA.	PROCEED WITH N2 SC	OUTH PROCEED WITH P197 TO P75 PROCEED WITH UMGAI ROAD		
12.9		0056328 - DADENI TO DURBAN				
		ED TAXI RANK LOAD AND PROCEED WITH D9 RWICK AVENUE.	55 PROCEED LELLOS D	RIFT TO P75 PROCEED WITH N2 NORTH PROCEED WITH M4		
12.10	2206LS2206LS00	0056329 - HYMAN TO TURTON				
	FROM APPROVE	ED TAXI LOAD PROCEED WITH LELLOS DRIFT	T 5 PROCEEWD WITH SI	POFU ROAD TO TURTON LOCATION.		
12.11	2206LS2206LS00	0056330 - LELLOS DRIFT TO TURTON				
	FROM APPROVE	ED TAXI RANK LOAD PROCEED WITH LELLOS	DRIFT 5 TO SPOFU RO	AD PROCEED TO TURTON LOCATION.		
12.12	2206LS2206LS00	0056331 - LELLOS DRIFT TO DURBAN				
			DRIFT 5 PROCEED WITH	D955 BHOBHWENI LOATION PROCEED TO R102 PROCEED WITH		
12.13		ROCEED WITH M4 TO WARWICK TAXI RANK. 0056332 - EMADUNGENI TO UMGOHA				
12.10				EED WITH P75 TO P197 PROCEED TO UMHOHA TAXI RANK.		
12.14		20156326 - QOLOQOLO TO SCOTTBURGH	ADDINGEINI KOAD PROC	EED WITH F/3 TO F19/ PROCEED TO UMHORA TAXI RANK.		
				197VIA UMZINTO PROCEED WITH P22 TO P23 TO SCOTTBURGH		
	TAXI RANK.					
12.15	2206SH2206LS1	0056327 - SCOTTBURGH TO QOLOQOLO				
		ED TAXI TRANK LOAD PROCEED WITH P23 TO	O P22 PROCEED WITH F	197 TO P75 TO QOLOQOLO LOACTION.		
12.16	2209WC22066V1	0055990 - QOLOQOLO TO UMZINTO.				
		LO TAXI RANK PICK UP AND PROCEED WITH		ZINTO TAXI RANK DIRECT AND RETURN.		
12.17	2209WC22067A1	0055993 - QOLOQOLO TO PORT SHEPSTONE	=			
	FROM QOLOQOLO PROCEED WITH P75 PICK AND PROCEED WITH LELLOS DRIFT 5 PICK UP AND PROCEED WITH SPOFU ROAD PICK UP AND PROCEED WITH R102 DIRECT TO PORT SHEPSTONE RANK AND LOAD BACK TO QOLOQOLO.					

transport GAZETTE Department: LGKZNG46-2023-FEB Transport **REGION: ALL** Province of KwaZulu-Natal 12.18 2209WC2206LS00055991 - QOLOQOLO TO DURBAN. FROM QOLOQOLO TAXI RANK PICK UP AND PROCEED WITH P197 ROAD, FROM P19 TO N2 FREEWAY PROCEEDING TO DURBAN JOYNER ROAD DROP OFF ONLY PROCEED TO M35 ROAD DROP OFF ONLY PROCEED WITH PROSPECTON ROAD JOINING OLD MAIN ROAD ISIPINGO JOINING M35 DROP OFF ONLY PROCEED TO R102 DROP OFF ONLY PROCEED WITH HIMALAYA ROAD DROP OFF ONLY PROCEED TO M4 FREEWAY TO DURBAN RANK IN WARWICK AVENUE AND RETURN USING M4 FREEWAY BACK TO N2 DIRECT AND RETURN TO KWA QOLOQOLO. 12.19 2209WC2206LS00055995 - NOMOYI TO DURBAN FROM NOMOYI /SNAGQU PICK UP AND PROCEED WITH D955 ROAD PICK UP PROCEED WITH LELLOS DRIFT 5 PICK UP A PROCEED WITH ROAD P75 PICK UP AND PROCEED WITH ROAD P197 INTO UMZINTO TAXI RANK, DROP OFF ONLY, WITH ROAD P22 JOIN P23 ROAD INTO SCOTTBURGH TAXI RANK DROP OFF ONLY PROCEED WITH N2 FREEWAY INTO ISIPINGO DROP OFF ONLY, PROCEED WITH JOYNER ROADE DROP OFF ONLY PROCEED WITH M35 DROP OFF ONLY, CROSS PROSPECTON ROAD WITH RANA ROAD DROP OFF ONLY PROCEED WITH M35 DROP OFF ONLY CROSS PROSPECTON ROAD WITH RANA ROAD DROP OFF ONLY PROCEED. 12.20 2209WC2209WC00055992 - QOLOQOLO TO TURTON FROM QOLOQOLO PROCEED WITH P75 PICK UP AND PROCEED WITH LELLOS DRIFT 5 PICK UP PROCEED WITH SPOFU ROAD PICK UP AND PROCEED TO TURTON RANK AND LOAD BACK TO QOLOQOLO.

		transport Department: Transport Province of KwaZulu-Natal		GAZETTE LGKZNG46-2023-FEB REGION: ALL		
1) 3)	Applicant: M SH ID NO. 0103115		2) 4)	Gazette Number: LGKZNG46-2023-FEB Applicant Address: P.O BOX 30802 HIBBERDENE		
5)	Existing Licence ID NO. NOT APP	e Holder: NOT APPLICABLE °LICABLE	6)	4186 Existing Licence Holder Address: NOT APPLICABLE		
7)	Type of applicat	tion: NEW OPERATING LICENCE	8)	Operating Licence Number: NOTAVAILABLE		
9)	Vehicle Type: M	IINIBUS	10)	1 X 15 (SEATED) + 0 (STANDING)		
11)	Region: UGU-O	GWINI				
12.1	22066V2206LS10	0056319 - UMZINTO TO QOLOQOLO				
		ED TAXI RANK LOAD AND PROCEED WITH P		P75 TO QOLOQOLO LOCATION.		
12.2	22067A2206LS10	0056323 - PORT SHEPSTONE TO QOLOQOLO)			
	_		102 PROCEED SPOFU RO	DAD TO LELLAS DRIFT 5 TO QOLOQOLO LOCATION.		
12.3	2206LS22066V10	0056333 - NOMOYI TO UMZINTO				
			955 TO LELLOS DRIFT 5	PROCEED WITH D955 TO HELLOS TO UMZINTO TAXI RANK.		
12.4	2206LS2206LS00056318 - EMADUNGENI TO DURBAN. FROM EMADUNGENI PICK UP PROCEED WITHI UMGAI ROAD PICK UP PROCEED WITH ROAD P75 PICK UP PROCEED WITH ROAD P197 VIA UMZINTO TAXI RANK DROP OFF ONLY PROCEED WITH P22 PROCEED WITH P23 ROAD VIA SCOTBURGH DROP OFF ONLY PROCEED WITH N2 FREEWAY VIA ISIPINGO THROUGH JOYNER ROAD PROCEED WITH M35 DROP OFF ONLY PROCEED WITH M35 DROP OFF ONLY PROCEED WITH PROSPECTON ROAD BACK TO N2 FREEWAY PROCEED WITH M4 FREEWAY TO WARWICK AVENUE IN DURBAN RANK DROP OFF AND LOAD BACK TO EMADUNGENI.					
12.5		0056320 - DURBAN TO QOLOQOLO.				
	FROM APPROVE TAXI RANK LOAD AND PROCEED WITH M4 PROCEED WITH N2 SOUTH AND PROCEED WITH P197 TO P75 AND QOLOQOLO GET TO LOCATION.					
12.6	2206LS2206LS00	0056322 - TURTON TO QOLOQOLO.				
	FROM APPROVE	ED TAXI RANK LOAD AND PROCEED TO SPO	FU ROAD PROCEED WIT	H LELLOS DRIFT 5 TO QOLOQOLO LOCATION.		
12.7		0056324 - DURBAN TO NOMOYI ED TAXI RANK LOAD AN PROCEED N2 SOUT	H AND PROCEED WITH N	14 PROCEED N2 SOUTH AND PROCEED WITH P197 TO P75 AND		
		I LELLOS DRIFT 5 TO D955 TO NOMOYI LOCA	ATION.			
12.8	FROM APPROVE		4 PROCEED WITH N2 SC	UTH PROCEED WITH P197 TO P75 PROCEED WITH UMGAI ROAD		
12.9		I ROAD TO MADUNGENI AREA. 0056328 - DADENI TO DURBAN				
12.0	FROM APPROVE		955 PROCEED LELLOS D	RIFT TO P75 PROCEED WITH N2 NORTH PROCEED WITH M4		
12.10		0056329 - HYMAN TO TURTON				
	FROM APPROVE	ED TAXI LOAD PROCEED WITH LELLOS DRIF	T 5 PROCEEWD WITH SI	POFU ROAD TO TURTON LOCATION.		
12.11		0056330 - LELLOS DRIFT TO TURTON				
	FROM APPROVE	ED TAXI RANK LOAD PROCEED WITH LELLO	S DRIFT 5 TO SPOFU RO	AD PROCEED TO TURTON LOCATION.		
12.12	2206LS2206LS00	0056331 - LELLOS DRIFT TO DURBAN				
		ED TAXI RANK AND PROCEED EITH LELLOS ROCEED WITH M4 TO WARWICK TAXI RANK.		D955 BHOBHWENI LOATION PROCEED TO R102 PROCEED WITH		
12.13	2206LS2206LS00	0056332 - EMADUNGENI TO UMGOHA				
	FROM APPROVE	ED TAXI RANK LOAD AND PROCEED WITH M	ADUNGENI ROAD PROC	EED WITH P75 TO P197 PROCEED TO UMHOHA TAXI RANK.		
12.14	2206LS2206SH1	0056326 - QOLOQOLO TO SCOTTBURGH				
	FROM APPROVE TAXI RANK.	ED TAXI RANK LOAD PROCEED WITH P75 PIG	CK UP PROCEED WITH P	197VIA UMZINTO PROCEED WITH P22 TO P23 TO SCOTTBURGH		
12.15		0056327 - SCOTTBURGH TO QOLOQOLO				
		ED TAXI TRANK LOAD PROCEED WITH P23 T	O P22 PROCEED WITH F			
12.16		10055990 - QOLOQOLO TO UMZINTO.				
			H ROAD P75 JOINING UM	ZINTO TAXI RANK DIRECT AND RETURN		
	FROM QOLOQOLO TAXI RANK PICK UP AND PROCEED WITH ROAD P75 JOINING UMZINTO TAXI RANK DIRECT AND RETURN.					
12.17	2209WC22067A10055993 - QOLOQOLO TO PORT SHEPSTONE FROM QOLOQOLO PROCEED WITH P75 PICK AND PROCEED WITH LELLOS DRIFT 5 PICK UP AND PROCEED WITH SPOFU ROAD PICK UP AND PROCEED WITH R102 DIRECT TO PORT SHEPSTONE RANK AND LOAD BACK TO QOLOQOLO.					

transport GAZETTE Department: LGKZNG46-2023-FEB Transport **REGION: ALL** Province of KwaZulu-Natal 12.18 2209WC2206LS00055991 - QOLOQOLO TO DURBAN. FROM QOLOQOLO TAXI RANK PICK UP AND PROCEED WITH P197 ROAD, FROM P19 TO N2 FREEWAY PROCEEDING TO DURBAN JOYNER ROAD DROP OFF ONLY PROCEED TO M35 ROAD DROP OFF ONLY PROCEED WITH PROSPECTON ROAD JOINING OLD MAIN ROAD ISIPINGO JOINING M35 DROP OFF ONLY PROCEED TO R102 DROP OFF ONLY PROCEED WITH HIMALAYA ROAD DROP OFF ONLY PROCEED TO M4 FREEWAY TO DURBAN RANK IN WARWICK AVENUE AND RETURN USING M4 FREEWAY BACK TO N2 DIRECT AND RETURN TO KWA QOLOQOLO. 12.19 2209WC2206LS00055995 - NOMOYI TO DURBAN FROM NOMOYI /SNAGQU PICK UP AND PROCEED WITH D955 ROAD PICK UP PROCEED WITH LELLOS DRIFT 5 PICK UP A PROCEED WITH ROAD P75 PICK UP AND PROCEED WITH ROAD P197 INTO UMZINTO TAXI RANK, DROP OFF ONLY, WITH ROAD P22 JOIN P23 ROAD INTO SCOTTBURGH TAXI RANK DROP OFF ONLY PROCEED WITH N2 FREEWAY INTO ISIPINGO DROP OFF ONLY, PROCEED WITH JOYNER ROADE DROP OFF ONLY PROCEED WITH M35 DROP OFF ONLY, CROSS PROSPECTON ROAD WITH RANA ROAD DROP OFF ONLY PROCEED WITH M35 DROP OFF ONLY CROSS PROSPECTON ROAD WITH RANA ROAD DROP OFF ONLY PROCEED. 12.20 2209WC2209WC00055992 - QOLOQOLO TO TURTON FROM QOLOQOLO PROCEED WITH P75 PICK UP AND PROCEED WITH LELLOS DRIFT 5 PICK UP PROCEED WITH SPOFU ROAD PICK UP AND PROCEED TO TURTON RANK AND LOAD BACK TO QOLOQOLO.

*			• • • • • • • • •				
1	transport		GAZETTE				
2	Department: Transport		LGKZNG46-2023-FEB				
-	Province of KwaZulu-Natal		REGION: ALL				
1)	Application Number: APP0150561	2)	Gazette Number: LGKZNG46-2023-FEB				
3)	Applicant: J CELE ID NO. 9006110481080	4)	Applicant Address: PO BOX1691				
	Association: GAMALAKHE TAXI OWNERS ASSOCIATION		MARGATE 4275				
5)	Existing Licence Holder: NOT APPLICABLE ID NO. NOT APPLICABLE	6)	Existing Licence Holder Address: NOT APPLICABLE				
7)	Type of application: NEW OPERATING LICENCE	8)	Operating Licence Number: NOTAVAILABLE				
9)	Vehicle Type: MINIBUS	10)	1 X 15 (SEATED) + 0 (STANDING)				
11)	Region: UGU-OGWINI						
12.1	2206EX22067A00055114 - GAMALAKHE TO PORT SHEPSTONE VIA SHE						
	FROM GAMALAKHE TOWNSHIP, OUR TAXIS PROCEED STRAIGHT TO ST MICHAELS USING KNOX GORE ROAD, TURN LEFT ONTO MARINE DRIVE, PROCEED TO R620, TURN RIGHT ONTO R012, TURN LEFT ONTO BAZLEY STREET, TURN RIGHT ONTO REYNOLD STREET, TURN LEFT ONTO DENNIS SHEPSTONE STREET AND BACK, TURN LEFT ONTO RYDER STREET, TURN LEFT ONTO BAZLEY STREET, TURN LEFT ONTO REYNOLD STREET, TURN LEFT ONTO MBANGO VALLEY AND BACK, TURN LEFT ONTO ALBERVILLE ROAD, TURN LEFT ONTO UMZIMKHULU SUGAR MILL ROAD /OLD DURBAN ROAD,TURN RIGHT ONTO N2 AND BACK TO R102, TURN LEFT ONTO MAIN HARDING THROUGH ESCOMBE STREET, TURN RIGHT ONTO REYNOLD STREET OR STRAIGHT TO AIKEN STREET, TURN RIGHT ONTO R102/ N2,TURN LEFT ONTO R620 BACK TO GAMALAKHE USING THE ROUTE MENTIONED ABOVE.						
	STOPPING POINTS.						
	FROM GAMALAKHE TOWNSHIP, INKULU, EMQOLOMBENI, QINABOUT, ESIGEDLENI, KWAXABA AND THEMBELIHLE PICKING AND DROPPING OFF PASSENGERS IN THE FOLLOWING AREA:- ST MICHAELS, SURF BAY, MYOLA, BEAXH TERMINUS, DAWN VIEW, OLD MAC DONALD, SHELLY BEACH, DRIVE IN NASH SERVICE STATION, ESAVIDI TECHNICAL COLLEGE, ZEBRA-MBANGO VALLEY, OGWINI REGIONAL OFFICE, PICKS PAY, PORT SHEPSTONE PROVINCIAL HOSPITAL, PORT SHEPSTONE POST OFFICE SHOPRITE CHECKERS, O.K. FURNITURE STORE, PORT SHEPSTONE HIGH SCHOOL, PORT SHEPSTONE JUNIOR PRIMARY, PORT SHEPSTONE SENIOR PRIMARY, SUID-NATAL HOERSKOOL, SUID-NATAL PRIMERE SKOOL, PORT SHEPSTONE PRIMARY, PORT SHEPSTONE SCHOOL, JAI HINDU PRIMARY, R.A. ENGAR PRIMARY, MARBURG PRIMARY, MERLEWOOD PRIMARY, MERLEWOOD SECONDARY, MARBURG SECONDARY, MERLEWOOD PRIMARY AND MERLEWOOD PRE-PRIMARY SCHOOL. DECISION: APPROVED.						
12.2	2206EX22067A00056412 - GAMALAKHE TO PORT SHEPSTONE ROUTE I	DESCRIPTION	:				
	FROM GAMALAKHE TOWNSHIP, TURN LEFT ONTO IZOTSHA/ OLD MAIN BUSHVALE ROAD, TURN RIGHT ONTO R102, TURN LEFT ONTO MAIN HARDING ROAD TO ESCOMBE STREET, TURN RIGHT ONTO AIKEN STREET, TURN LEFT TONTO REYNOLD STREET, TURN LEFT ONTO BAZLEY STREET, TURN RIGHT ONTO 7620, TURN LEFT ONTO MARINE DRIVE, TURN LEFT ONTO BAZLEY STREET, TURN RIGHT ONTO R620, TURN LEFT ONTO MARINE DRIVE, TURN LEFT ONTO BAZLEY STREET, TURN RIGHT ONTO R620, TURN LEFT ONTO MARINE DRIVE, TURN LEFT ONTO BAZLEY STREET, TURN RIGHT ONTO R620, TURN LEFT ONTO MARINE DRIVE, TURN LEFT ONTO TEDDER ROAD AND BACK, TURN LEFT ONTO BOBBY LOCK ROAD, TURN ONTO LOUIS BOTH AVENUE, TURN LEFT ONTO LINKS ROAD, TURN LEFT ONTO DBOBBY LOCK ROAD, AND TURN RIGHT ONTO BUSHVALE ROAD OR FROM BOBBY LOCK ROAD LURN RIGHT TO LINKS ROAD, TURN LEFT TO TEDDER ROAD, PROCEED TO ALEXANDER ROAD, TUR LEFT ONTO BUSHVALE ROAD OR FROM BOBBY LOCK ROAD LURN RIGHT TO LINKS ROAD, TURN LEFT TO TEDDER ROAD, PROCEED TO ALEXANDER ROAD, TUR LEFT ONTO BUSHVALE ROAD OR FROM BOBBY LOCK ROAD LURN RIGHT TO LINKS ROAD, TURN LEFT TO TEDDER ROAD, PROCEED TO ALEXANDER ROAD, TUR LEFT ONTO BUSHVALE ROAD ON FROM BOBBY LOCK ROAD LURN RIGHT TO LINKS ROAD, TURN SROAD, TURN LEFT ONTO BUSHVALE ROAD ON GAMALAKHE OR BACK TO PORT SHEPSTONE. STOPPING POINTS: PICK UP AND DROP OF PASSENGERS FROM THI FOLLOWING AREAS: GAMALAKHE TOWNSHIP, INKULU, QINABOUT, ESIGEDLENI, KWAXABA, EMQOLOMBENI, MARBURG, PORT SHEPSTONE TOWN, ZEBRA / MBANGO VALLEY, OGVINI REGIONAL OFFICE, NASH SERVICE STATION, PORT SHEPSTONE / ESANJI TECHNICAL COLLEGE, PORT SHEPSTONE HOSPITAL, PICK 'N PAY, PORT SHEPSTONE POST OFFICE, O.K. FURNITURE, SHOPRITE CHECKERS, OLD MAC DONALD, DAWN VIEW, BEACH TERMINUS, MYOLA, SURF BAY, ST MICHAEL'S SHELLY BEACH, ESKOM, IVUNGU, IKOMITI EZINYONINI, MANABA FEDERATED TIMBERS, BP GARAGE, ENGING GARAGE, SPAR SUPERMARKET, MANABA, ENKONGWENI, MARGATE TOWN, CHECKERS, SCHORLE TOWN, CHECKERS, SHOPRITE CHECKERS, CHECKERS, MARGATE POLICE STATION, PICK 'N PAY, VILLAGE OF HAPPINESS, MARGATE SPORTS SCHOOL, MARGATE PROVINCIAL HOSPITAL, MARGATE						
12.3	2206EX22067A00056413 - GAMALAKHE TO PORT SHEPSTONE VIA IZOT						
10.1	FROM GAMALAKHE TOWNSHIP PROCEED TO LAMALA, TURN LEFT ONTO IZOTSHA/ BUSHVALE ROAD, PROCEED TO MARBURG, TURN LEFT ONTO HARDING ROAD/ N2 AND BACK, TURN LEFT ONTO UMZIMKHULU SUGAR MILL ROAD, TURN RIGHT ONTO ALBERSVILLE ROAD, TURN RIGHT ONTO ALBERSVILLE ROAD, PROCEED ONTO REYNOLD STREET, TURN RIGHT ONTO DENNIS PORT SHEPSTONE STREET, PROCEED TO MARINE DRIVE AND BACK, TURN RIGHT ONTO REYNOLD STREET, TURN LEFT ONTO BAZLEY STREET, TURN LEFT ONTO R102, TURN LEFT ONTO R102, TURN LEFT ONTO ALBERSVILLE ROAD, PROCEED ONTO REYNOLD STREET, TURN LEFT ONTO BAZLEY STREET, TURN LEFT ONTO R102, TURN LEFT ONTO R102, TURN LEFT ONTO ALKEN STREET AND TURN LEFT ONTO ESCOMBE STREET AND BACK TO GAMALAKHE. STOPPING POINTS: GAMALAKHE - MARGATE TAXI OWNERS ASSOCIATION'S TAXIS TRANSPORT PASSENGERS FROM GAMALAKHE TOWNSHIP, IMKULU, QINABOUT, ESIGEDLENI, EMOOLOMBENIAND THEMBALIHLE FULL OF PASSENGERS PICKING AND DROPPING OF PASSENGERS IN THE FOLLOWING AREA: IZOTSHA, EMNQAMULEZVENI, SKOGHEIM, MARBURG BATES AND PORT SHEPSTONE TOWN, PICK AND DROP OFF LEARNERS AT MARBURG SECONDARY, MELERWOOD SECONDARY, MERLEYWOOD PRIMARY, MERLEWOOD PRE-PRIMARY. MARBURG PRIMARY, RA ENGAR PRIMARY, PORT SHEPSTONE PRIMARY, JAI HINDU PRIMARY, PORT SHEPSTONE SECONDARY, PORT SHEPSTONE JUNIOR AND SENIOR PRIMARY, SUID-NATAL HOERSKOOL. PORT SHEPSTONE PRIMARY, JAI HINDU PRIMARY, PORT SHEPSTONE HIGH SCHOOL, PICK 'N PAY, PORT SHEPSTONE POST OFFICE, O.K. FURNITURE, SHOPRITE CHECKERS AND BACK TO GAMALAKHE TOWNSHIP						
12.4	2206EX22067A00056418 - GAMALAKHE VIA MARGATE TO PORT SHEPS						
	MARGATE - GAMALAKHE TAXI OWNERS ASSOCIATION TAXIS FROM TH MARGATE USING MARINE DRIVE, TURN RIGHT ONTO ERAMUS ROAD, ALEXANDER ROAD, TURN RIGHT ONTO TEDDER STREET, PROCEED T ROAD, PROCEED TO ROOSEVELDT STREET, WARSTKI DRIVE, TURN L LEFT ONTO BAZLEY STREET, TURN RIGHT ONTO CONNER STREET, TURN STREET, AND BACK TO RYDER STREET, TURN RIGHT ONTO ESCOMBE STREET, TURN LEFT ONTO MBANUO VALLEY ROAD AND BACK, TURN ROAD, TURN RIGHT ONTO N2 AND BACK. TURN LEFT ONTO MAIN HAR THE SAME ROUTE AS MENTIONED ABOVE. STOPPING POINTS: OUR TJ PASSENGERS FROM THE FOLLOWING AREAS: CHECKERS, PRIDE ANL CHECKERS, MARGATE SPORTS SCHOOL, MARGATE PRE - PRIMARY, \ MARGATE AIRPORT, EZIMISMINI, ILUSTRE PLATINU, KWAMALANDELJ EZINYOWINI, KOMITI, ST MICHAEL'S, SURF BAY, ESKOM, SHELLY BEAK SERVICE STATION, PORT SHEPSTONE/ESVIDI TECHNICAL COLLEGE, I N'PAY, PORT SHEPSTONE HIGH SCHOOL, PORT SHEPSTONE SEN JAHIHOU, MARBURG PRIMARY, MERLERWOOD PRIMARY, MELEWOOD BACK TO MARGATE USING THE ABOVE MENTIONED ROUTE. DECISION	PROCEED TO O LOUIS BOTI CEFT ONTO R6 URN LEFT ON E STREET, TU LEFT ONTO A DDING ROAD, F AXIS FROM OI D PRIDE, MAR AXIS FROM OI D PRIDE, MAR A, KWAGXAG OL, MYOLA, BI DUWINI REGIG CIAL HOSPITA HOR PRIMARY D PRE/PRIMA	WARSTKI DRIVE, ROOSEVELDT STREET, TURN RIGHT ONTO HA AVENUE, LINKS ROAD, BOBBY LOCK AND BACK TO PETER 20, PROCEED TO MARINE DRIVE, TURN RIGHT ONTO R102, TURN TO REYNOLD STREET, TURN LEFT ONTO DENNIS SHEPSTONE RN LEFT ONTO ROBINSON STREET, TURN LEFT ONTO REYNOLD LBERSVILLE ROAD, TURN LEFT ONTO UMZIMKHULU/OLD DURBAN PROCEED TO ESCOMBE STREET, RETURN TO MARGATE USING JR PICK UP POINTS IN MARGATE PICK UP AND DROP OFF GATE TOWN, MARGATE POLICE STATION, PICK 'N PAY, SHOPRITE APPINESS, MARGATE PRIVATE HOSPITAL, EXTENSION 387, (A, SOUTH COAST ACADEMY, ENKONGWENI, MANABA, EACH TERMINUS, DRIVE INN, DAWN VIEWOLD MAC DONALD, NASH DNAL OFFICE, OSLO BEACH, ZEBRAV UMBAUGO VALLEY, PICK L, PORT SHEPSTONE JUNIOR PRIMARY, PORT SHEPSTONE PORT SHEPSTONE PIMARY, MARBURG SECONDARY, AND				

1		4		
M		transport		GAZETTE
1		Department: Transport		LGKZNG46-2023-FEB
	States - States	Province of KwaZulu-Nata	I	REGION: ALL
12.5	2206EX2206EZ0	0055111 - GAMALAKHE TO MARGATE.		
	TURN LEFT ON PASS SEASLOP MARINE DRIVE, SHEPSTONE ST ONTO MBANGO	TO LOUIS BOTHA AVENUE, TURN RIGH ES, PROCEED TO WARTSKI DRIVE, TH TURN RIGHT ONTO R102, TURN LEFT REET AND BACK, TURN LEFT ONTO R VALLEY ROAD AND BACK TO ALBERS'	SHVALE ROAD, TURN LEFT INTO BOBBY LOCK, TU T INTO BOBBY LOCK, TURN, RIGHT ONTO LINKS F ROUGH ERASMUS ROAD, TURN RIGHT ONTO MAI ONTO BAZLEY STREET, TURN LEFT ONTO EXCOMBE STF VILLE ROAD, TURN RIGHT ONTO ESCOMBE STF VILLE ROAD, TURN LEFT ONTO UMZIMKHULU SU I HARDING ROAD OR PROCEED TO R102 AND BAC	ROAD, TURN RIGHT ONTO ROOSEVELDT ROAD, RINE DRIVE, PROCEED TO R620 THROUGH TO DLD STREET, TURN LEFT ONTO DENNIS REET, TURN LEFT ONTO REYNOLD, TURN LEFT GAR MILL ROAD PROCEED TO MARBURG, TURN
	STOPPING POIN			
	UP AND DROPP HOSPITAL MARI STATION, VILLA EZINYONINI, IVL SERVICE STATI PAY, PORT SHE SHEPSTONE HI SHEPSTONE PF	ING OFF PASSENGERS IN THE FOLLO GATE SPORT SCHOOL, MARGATE PRE GE OF HAPPINESS, CHECKERS, PICK I JNGU, IKOMITI ST MICHAEL'S SURF BA ON, PORT SHEPSTONE / ESAVIDI TECH- PSTONE PROVINCIAL HOSPITAL, POR GH SCHOOL, PORT SHEPSTONE JUNIC RIMARY SCHOOL, PORT SHEPSTONE S JOL, R.A ENGAR PRIMARY SCHOOL, ME	SIGEDLENI, EMOOLOMBENI, ESIKHALENI, THEMI WING AREA: MARGATE EXTENSION 387, EZINSIMI -PRIMARY SCHOOL, MARGATE PRIMARY SCHOOI N PAY, SHOPRITE CHECKERS, KWAMALANDELA, J Y, SHELLY BEACH, MYOLA BEACH TERMINUS, OL IMICAL COLLEGE, OGWINI REGIONAL OFFICE, OS T SHEPSTONE POST OFFICE, SHOPRITE CHECKE R PRIMARY SCHOOL, PORT SHEPSTONE SENIOF ECONDARY SCHOOL, JAIHINDU PRIMARY SCHOOL :RLEWOOD SECONDARY SCHOOL, MERLEWOOD	3// LUSTRE PLATING, MARGATE PRIVATE ., SOUTH COAST ACADEMY, MARGATE POLICE KWAGXAGXA, ENKONGWENI, MANABA, D MAC DONALD, DRIVE-IN, DAWN VIEW, NASH I.O BEACH, ZEBRAMBANGO VALLEY, PICK 'N RS IN PORT SHEPSTONE TOWN, PORT R PRIMARY, SUID-NATAL HORRSKOOL, PORT L, MARBURG SECONDARY SCHOOL, MARBURG
12.6	2206EX2206EZ0	0056417 - GAMALAKHE VIA MARGATE	VIA IVUNGU/ST MICHAEL/SHELLY BEACH/IZOTSH/	A ROUTE DESCRIPTION:
	ESKOM, SHELLY TO WARSTKI DF LOCK AND BACI ASSOCIATION'S QIMAABOUT, ES HAPPINESS, MA	Y BEACH AND BACK STILL USING MARI RIVE ONTO ROOSEVELDT STREET PICI K, USING THE SAME ROUTE AS MENTIG TAXIS PICK UP AND DROP OFF PASSE SIGEDLENI, KWAXABA, ST MICHAELS, S RIGATE PRIVATE HOSPITAL, MARGATE NI, LUSTRE PLATING OR VIA ZOTSHA U	ONTO LAMALIA STRAIGHT TO ST MICHAEL'S, TUF NE DRIVE, TURN LEFT INTO MARGATE TOWN, TU KING UP AND DROPPING OF PASSENGERS, PROC DNED - ABOVE BACK TO GAMALAKHE TOWNSHIP INGERS FROM GAMALAKHE TOWNSHIP, INKULU, HELLY BEACH, IVUNGU EZINYONINI, MANABA, EI SPORT SCHOOL, MARGATE PRE-PRIMARY, MAR ISING BUSHYVALE ROAD ZOTSHA, TURN RIGHT (RN RIGHT ONTO ERASMUS ROAD, PROCEED SEED ONTO TEDDER STREET, ACROSS BOBBY STOPPING POINTS: MARGATE - GAMALKHE THEMBALIHLE, EMQOLOMBENI, ENSAMUWINI, IKONGWENI, MARGATEIN TOWN, VILLAGE OF IGATE PRIMARY, SOUTH COAST ACADEMY,
12.7	KZPRERC27249	3/1 - 1.4 GAMALAKHE TO MARGATE		
	ALTERNATE RO	OUTE 2		
	FORWARD JOU	RNEY		
	ALONG D202, TI 5 / VIENNA DR., I UVONGO — TUI OFF EN ROUTE SEASLOPES RD TURN LEFT INTO INTO AND ALON COLLINGWOOD RETIEF ST 67 — MC CULLUM RD AND ALONG MA ALONG TEDDER DROP OFF NEX PUBLIC LIBRAR NORTH DR — P 2 — 82 AND BAC	JIRN LEFT INTO AND ALONG HILLSIDE I BOND AVE / TURN RIGHT INTO AND AL RN RIGHT INTO AND ALONG WADEBRIE RETURN TO UVONGO DR TURN RIGHT O, TURN LEFT INTO AND ALONG BAUHA O AND ALONG AZALEA ST 9, 93, TURN I IG WINGATE AVE, TURN LEFT INTO AND 184 44, TURN LEFT INTO AND ALONG ROC 29, TURN LEFT INTO AND ALONG ROC 29, TURN LEFT INTO AND ALONG ROC 29, TURN LEFT INTO AND ALONG ROC 20, TURN RIGHT INTO AND ALONG NOR 7 TO MARGATE PRIVATE HOSPITAL TU 7, TURN RIGHT INTO AND ALONG NOR ICK UP AND DROP OFF NEXT TO VILLA 34, TURN LEFT INTO AND ALONG NOR 74, TURN LEFT INTO AND ALONG NOR	N ROUTE AS PER 1.4 ABOVE UP TO R620 AT ST M CRESC., NOLANGENI RD 5 — 84, FAIRWAY 1— 17 ONG MARINE DR, TURN RIGHT INTO AND ALONG DGE RD, TURN LEFT INTO AND ALONG PIONEER F INTO AND ALONG R620 PICK UP AND DROP OFF INTO AND ALONG READ PICK UP AND DROP OF ALONG ALEXANDER AVE PICK UP AND DROP OF ALONG ALEXANDER AVE PICK UP AND DROP OF ALLY RD 36 —42 PICK UP AND DROP OFF EN RC SEVELDT ST, TURN LEFT INTO AND ALONG VAD ALAWRSKI DR, TURN LEFT INTO AND ALONG VAD I ALONG OFF AT SEASLOPES TURN RIGHT INT INN LEFT INTO AND ALONG MURCE AVE 2 — 28 TH DR 26, TURN LEFT INTO AND ALONG STURTG GE OF HAPPINESS — OR TURN RIGHT INTO AND I DR 27.2, PROCEED TO SEAVIEW RD 67 - 24, TU INC POFF NEXT TO SHOPRITE — TURN RIGHT INT	TO VENICE DR / BERON DR / GRINDEWALD DR OSTEN DR 28, 32 PICK UP AND DROP OFF AT D/UVONGO DR / D687 PICK UP AND DROP ALONG R620 TURN RIGHT INTO AND ALONG ULETT INTO AND ALONG BAUHANIA AVE 15, K UP AND DROP OFF EN ROUTE TURN LEFT FF EN ROUTE PROCEED INTO AND ALONG DITE TURN RIGHT INTO AND ALONG PIET NIEKERK ST, TURN RIGHT INTO AND ALONG ONARD ST / BERMAN RD, TURN RIGHT INTO O AND ALONG WARTSKI DR PICK UP AND PICKUP AND DROP OFF NEXT OT MARGATE JESSE DR, TURN LEFT INTO AND ALONG ALONG JENKINS, PROCEED TO CAMPBELL RD INN RIGHT INTO AND ALONG VALLEY RD. TURN
	RETURN ROUTE			
12.8		MALAKHE TOWNSHIP GENERALLY ALC 33 - 1.5 GAMALAKHE TO SOUTH COAST	ONG THE FORWARD ROUTE IN REVERSE.	
12.0	FORWARD ROU			
	FROM APPROVI ROAD, AT THE T ALONG P200, TU PICK UP AND DI	ED TAXI RANK IN GAMALAKHE, TURN L IRAFFIC CIRCLE, YIELD LEFT, PROCEE JRN RIGHT INTO AND ALONG P55, PRC ROP OFF NEXT TO SOUTH COAST TOY	EFT INTO AND ALONG RAY NKONYENI ROAD, PR DINTO AND ALONG D2125 WHICH BECOMES P48 CCEED WITH P55, TURN RIGHT ONTO ROUND ABC OTA — RETURN AND TURN LEFT ONTO ROUND – DROP OFF ZONE — PICK UP AND DROP OFF AT S	2, PROCEED WITH P482, TURN LEFT INTO AND DUT, TURN LEFT TO SOUTH COAST TOYOTA — – ABOUT, TURN RIGHT INTO AND ALONG P55,
	RETURN JOURN	NEY		
			ONG THE FORWARD ROUTE IN REVERSE.	
12.9		82 - 1.6 GAMALAKHE TO SHELLY BEAC	н	
	AT TRAFFIC, CI ALONG R620 — ZONE.	ED TAXI RANK IN GAMALAKHE TOWNSI RCLE YIELD LEFT, PROCEED TO D2125 PICK UP AND DROP OFF NEXT TO ST I	HIP, TURN LEFT INTO AND ALONG RAY NKONYEN WHICH BECOMES P482, PROCEED WITH P482, C WICHAEL'S — ON — SEA, ABRIE SPIES, ESKOM AT	ROSS P200 ONTO D202, TURN LEFT INTO AND
	RETURN JOURN			
	RETURN TO GA	MALAKHE TOWNSHIP GENERALLY FOL	LOWING THE FORWARD ROUTE IN REVERSE.	

	24	twomenout	0 A 7 E T T E
M		transport	GAZETTE
Sh		Department:	LGKZNG46-2023-FEB
-	AND	Transport Province of KwaZulu-Natal	REGION: ALL
1			
12.10	KZPRERC27406	31 - 1.7 GAMALAKHE TO EXT 3, 7 & 8	
	FORWARD JOUI	RNEY	
	TRAFFIC CIRCLI PROCEED WITH LEFT INTO AND AVE, TURN LEF FLAMBOYANT A	E YIELD LEFT, PROCEED INTO AND ALONG I P200, TURN LEFT INTO AND ALONG BOBB' ALONG WARTSKI DR / ROOSEVELDT ST — I INTO AND ALONG ALEXANDER AVENUE, T VE, AZALEA ST 9, 93, BAUHANIA AVE 15, TU	NTO AND ALONG RAY NKONYENI ROAD, PROCEED WITH RAY NKONYENI ROAD, AT D2125 WHICH BECOMES P482, PROCEED WITH P482, TURN RIGHT INTO AND ALONG P200, 'LOCK, PROCEED TO SHEPSTONE AVENUE - PICK UP AND DROP OFF EN ROUTE — TURN PICK UP AND DROP OFF EN ROUTE — TURN RIGHT INTO AND ALONG TEDDER / JELLICOE URN RIGHT INTO AND ALONG WINGATE AVENUE, TURN RIGHT INTO AND ALONG RN LEFT INTO AND ALONG FIR AVE 10, TURN RIGHT INTO AND ALONG BAUHANIA AVE 45, JP AND DROP OFF EN ROUTE — TURN LEFT TO KWAMASINENGE / EXTENSION 8.
	RETURN ROUTE	1	
	RETURN TO GA	MALAKHE TOWNSHIP GENERALLY ALONG	HE FORWARD ROUTE IN REVERSE.
12.11	KZPRERC27407	78 - 1.1 GAMALAKHE TO MARGATE	
	FORWARD ROU	TE	
	THE TRAFFIC CI BUSHYVALE RD ROUTE TURN LE LEFT INTO AND PROCEED WITH	IRCLE YIELD LEFT, PROCEED INTO AND AL , TURN LEFT INTO AND ALONG BOBBY LOC EFT INTO AND ALONG LOUIS BOTHA AVE, T ALONG TEDDER AVE, TURN RIGHT INTO AN WARTSKI DR PICK UP AND DROP OFF NE?	URN LEFT INTO AND ALONG RAY NKONYENI RD, PROCEED WITH RAY NKONYENI RD, AT NG D2125 WHICH BECOMES P482, PROCEED WITH P482, TURN RIGHT INTO AND ALONG K, TURN RIGHT INTO AND ALONG TEDDER AVE AND BACK PICK UP AND DROP OFF EN JRN RIGHT INTO AND ALONG BOBBY LOCK, TURN RIGHT INTO AND ALONG LINKS RD, TURN ID ALONG ROOSEVELDT ST, PASS SEASLOPE PICK UP AND DROP OFF AT SEASLOPE T TO MARGATE HOSPITAL AND SHOPRITE CHECKERS - TURN RIGHT INTO AND ALONG N PAY TURN LEFT INTO MARGATE / EMOYENI TAXI RANK.
	RETURN JOURN	IEY	
	RETURN TO GA	MALAKHE TOWNSHIP GENERALLY ALONG	HE FORWARD ROUTE IN REVERSE.
12.12	KZPRERC27408	27 - 1.2 GAMALAKHE TO PORT SHEPSTONE	/ SHELLY BEACH
	FORWARD ROU	TE	
	WITH R620 PICK OFF NEXT TO P TURN LEFT INT SHEPSTONE JU	(UP AND DROP OFF ALONG R620 TURN RIC ORT SHEPSTONE HIGH SCHOOL, PORT SHI O AND ALONG REYNOLDT ST, TURN LEFT IN NIOR / SENIOR PRIMARY, SUID NATAL HIGH	T MICHAEL'S USING KNOX GORE RD, TURN LEFT INTO AND ALONG MARINE DR, PROCEED HT INTO AND ALONG R102, TURN LEFT INTO AND ALONG BAZLEY ST PICK UP AND DROP PSTONE HOSPITAL, HIBISCUS HOSPITAL, TURN RIGHT INTO AND ALONG CONNOR ST, ITO AND ALONG DENNIS SHEPSTONE ST PICK UP AND DROP OFF NEXT TO PORT SCHOOL RETURN AND TURN LEFT INTO AND ALONG RYDER ST PICK UP AND DROP OFF AND ALONG ESCOMBE ST / NELSON MANDELA DR, TURN RIGHT INTO PORT SHEPSTONE
	RETURN JOURN	IEY	
		MALAKHE TOWNSHIP GENERALLY ALONG	HE FORWARD ROUTE IN REVERSE.
12.13	KZPRERC27408	76 - 1.3 GAMALAKHE TO PORT SHEPSTONE	
	FORWARD ROU	TE	
	EMQOLOMBENI INTO AND ALON LEFT INTO AND	, NSANGWINI, MADLALA, OKHALWENI, THAF IG L1025 AND BACK TO D916. AT THE TRAFF	INTO AND ALONG RAY NKONYENI RD, (D916) PICK UP AND DROP OFF AT LNKULU, ENI, QINABOUT, MSIKABA, RETURN AND PROCEED INTO AND ALONG D916, TURN LEFT IC CIRCLE YIELD LEFT, PROCEED INTO AND ALONG D2125, WHICH BECOMES P482, TURN OUTE TURN RIGHT INTO AND ALONG N2, TURN LEFT INTO AND ALONG MAIN HARDING RD
	RETURN JOURN	IEY	
	RETURN TO GA	MALAKHE TOWNSHIP GENERALLY ALONG	THE FORWARD ROUTE IN REVERSE.
12.14	KZPRERC27409	25 - 1.4 GAMALAKHE TO PORT SHEPSTONE	
	FORWARD ROU	TE	
	PROCEED TO D ROUTE PROCEE HLANGANANI PI LEFT INTO AND NEXT TO JAI HIM BACK PICK UP A AND ALONG DE	2125 WHICH BECOMES P482, PROCEED TO ED WITH BUSHYVALE RD, TURN LEFT INTO RIMARY / MERLEWOOD PRE-PRIMARY, MAI ALONG UMZIMKHULU SUGAR MILL RD (P46 4D AND PORT SHEPSTONE SECONDARY PF IND DROP OFF NEXT TO PORT SHEPSTONE NNIS SHEPSTONE ST - PICK UP AND DROP	NTO AND ALONG RAY NKONYENI RD (0916), AT THE TRAFFIC CIRCLE YIELD LEFT, LAMALIA, TURN LEFT INTO AND ALONG BUSHYVALE RD PICK UP AND DROP OFF EN AND ALONG N2 AND BACK PICK UP AND DROP OFF NEXT TO MERLEWOOD SECONDARY, BURG SECONDARY, MARBURG PRIMARY, RA ENGAR PRIMARY, JAI HIND PRIMARY TURN 4), TURN RIGHT INTO AND ALONG PELICAN / ALBERSVILLE RD PICK UP AND DROP OFF IOCEED WITH ALBERSVILLE RD, TURN RIGHT INTO AND ALONG MBANGO VALLEY RD AND PRIMARY. TURN RIGHT INTO AND ALONG MEMORIAL / REYNOLDT ST, TURN RIGHT INTO OFF NEXT TO PORT SHEPSTONE JUNIOR / SENIOR PRIMARY, SUID - NATAL HIGH SCHOOL – DCEED INTO PORT SHEPSTONE TAXI RANK.
	RETURN JOURN	IEY	
	RETURN TO GA	MALAKHE TOWNSHIP GENERALLY ALONG	HE FORWARD ROUTE IN REVERSE.

		transport Department: Transport Province of KwaZulu-Natal	GAZETTE LGKZNG46-2023-FEB REGION: ALL					
12.15	KZPRERC2740974 - 1, 5 GAMALAKHE TO MARGATE / IZOTSHA / IVUNGU /ST MICHAELS / SHELLY BEACH							
	FORWARD ROUT	FORWARD ROUTE						
	NSANGWINI, QIN AT MSIKABA, TU ONTO D21251 / F ALONG R620 / M ALONG R620 / M ALONG P196 PIC SHELLY BEACH INTO AND ALON CHECKERS, MAF TURN RIGHT ON	IABOUT, ESIGEDLENI, KWAXABA, KWAMADLALA USIN RN RIGHT ONTO P55, TURN RIGHT ONTO R620, PROC 4482, TURN LEFT ONTO P200 PICK UP AND DROP OFF ARINE DR, OR ALTERNATIVELY FROM LZOTSHA PRO K: UP AND DROP OFF EN ROUTE TURN RIGHT ONTO I PICK UP AND DROP OFF OPPOSITE ESKOM, SURF BA G UPLANDS / ERASMUS AD PICK UP AND DROP OFF (GGATE PRIVATE HOSPITAL - PROCEED ONTO WARTS	ALONG D916 - PICK UP COMMUTERS AT LNKULU, GUGULETHU, EMQOLOMBENI, G D916, RETURN AND TURN LEFT INTO AND ALONG L1025 PICK UP COMMUTERS IEED TO MARGATE / EXT 3, 7 & 8 OR ALTERNATIVELY FROM D916 PROCEED EN ROUTE TURN RIGHT ONTO R39 / P55 / L2OTSHA RD, TURN RIGHT INTO AND CEED WITH P200, TURN RIGHT INTO AND ALONG N2, TURN LEFT INTO AND R102, TURN LEFT ONTO R620 – PICK UP AND DROP OFF EN ROUTE PROCEED TO Y, ST MICHAEL'S, LVUNGU, MANABA TURN LEFT ONTO MARINE DR, TURN RIGHT DPPOSITE OLD PRICE AND PRIDE, MARGATE POLICE STATION, PICK N PAY, KI / LAWENSKI DR - TURN LEFT ONTO ROOSEVELDT / TEDDER / JELLICOE AVE, I LEFT ONTO LOUIS BOTHA AVE, TURN RIGHT ONTO LAWENSKI / WARTSKI DR,					
	RETURN JOURN							
	RETURN TO GAM D2125 AND D916		ARD ROUTE IN REVERSE USING MAINLY R620, R102, P196, P200 AND P482 /					
12.16	KZPRERC274136	6 - 1.1 GAMALAKHE TO PORT SHEPSTONE						
	FORWARD JOUF	RNEY						
	TRAFFIC CIRCLE TURN RIGHT INT L 1025, RETURN UP AND DROP O SKOGHEIM — TL DROP OFF NEXT TURN RIGHT INT WATTLE DR, TUF ALONG DEEP VA HARDING RD)—	FROM APPROVED TAXI RANK IN GAMALAKHE, TURN LEFT INTO AND ALONG RAY NKONYENI ROAD (0916 PROCEED WITH RAY NKONYENI ROAD, AT TRAFFIC CIRCLE, YIELD LEFT, PROCEED INTO AND ALONG D2125 OR ALTERNATIVELY, FROM APPROVED TAXI RANK IN GAMALAKHE TOWNSHIP, TURN RIGHT INTO AND ALONG RAY NKONYENI ROAD, TURN RIGHT INTO AND ALONG D2125, WHICH BECOMES P482, PROCEED WITH P482, TURN LEFT INTO AND ALONG D2125, WHICH BECOMES P482, PROCEED WITH P482, TURN LEFT INTO AND ALONG P200 — PICK UP AND DROP OFF ALONG P200 EG IZOTSHA, EMNQAMULEZWENI, SKOGHEIM — TURN LEFT INTO AND ALONG 022 — PICK UP AND DROP OFF ALONG P200 EG IZOTSHA, EMNQAMULEZWENI, SKOGHEIM — TURN LEFT INTO AND ALONG 02 — PICK UP AND DROP OFF NEXT TO HLANGANANI PRIMARY — RETURN TO N2 AND TURN LEFT INTO AND ALONG P200 — PICK UP AND DROP OFF NEXT TO HLANGANANI PRIMARY — RETURN TO N2 AND TURN LEFT INTO AND ALONG P200 — PICK UP AND DROP OFF NEXT TO HLANGANANI PRIMARY — RETURN TO N2 AND TURN LEFT INTO AND ALONG P200 — PICK UP AND DROP OFF NEXT TO MERLEWOOD PRIMARY AND MERLEWOOD PRE-PRIMARY — RETURN TO N2 AND TURN LEFT INTO AND ALONG PALM DR, 2, PROCEED TO MARBURG — PICK UP AND DROP OFF NEXT TO MERLEWOOD PRIMARY AND MERLEWOOD PRE-PRIMARY — RETURN TO ALONG DALM DR, 2, PROCEED TO MARBURG — PICK UP AND DROP OFF NEXT TO MARBURG SECONDARY — PAND CROP OFF EN ROUTE — TURN LEFT INTO AND ALONG P2, P196 (MAIN HARDING RD) — PICK UP AND DROP OFF NEXT TO MARBURG SECONDARY — RETURN AND TURN LEFT INTO AND ALONG N2, P196 (MAIN HARDING RD) — PICK UP AND DROP OFF EN ROUTE — TURN LEFT INTO AND ALONG N2, P196 (MAIN HARDING RD) — PICK UP AND DROP OFF EN ROUTE — PROCEED WITH P196, TURN LEFT INTO AND ALONG SLIPWAY ST, TURN RIGHT INTO PORT SHEPSTONE TAXI RANK						
	RETURN JOURNEY							
	RD TURN RIGHT OFF NEXT TO HL ALONG PINE ST- ALONG WATTLE ALONG P200, TU LL 025 PICK UP / AND DROP OFF	INTO AND ALONG N2 — PICK UP AND DROP OFF NEX ANGANANI PRIMARY — RETURN INTO AND ALONG N — PICK UP AND DROP OFF NEXT TO MERLEWOOD PF DR, PALM DR, N2, AT MARBURG TURN RIGHT INTO AI IRN RIGHT INTO AND ALONG P482, PROCEED TO D212 ND DROP OFF ALONG 1.41025 — RETURN AND TURN	AND ALONG SLIPWAY ST, TURN RIGHT INTO AND ALONG P196 (MAIN HARDING CT TO MERLEWOOD SECONDARY — PROCEED WITH N2 — PICK UP AND DROP 2, TURN LEFT INTO AND ALONG PALM DR, WATTLE OR, TURN RIGHT INTO AND RIMARY AND MERLEWOOD PRE — PRIMARY, RETURN AND TURN LEFT INTO AND SLONG P200 — PICK UP AND DROP OFF ALONG P200 — PROCEED INTO AND SC / RAY NKONYENI ROAD, TURN RIGHT INTO AND ALONG LL 025, PROCEED WITO I RIGHT INTO AND ALONG D916, TURN LEFT INTO AND ALONG DL 089 — PICK UP ALONG D916, TURN RIGHT INTO AND ALONG AL 4409, A2408, A2407					
12.17	KZPRERC274136	6/1 - 1.1 GAMALAKHE TO PORT SHEPSTONE						
	ALTERNATE ROU	JTE 1						
	CRESTON COLL TURN RIGHT INT RETURN INTO AI AND ALONG DEN SHEPSTONE ST, LEFT INTO AND	EGE — PICK UP AND DROP OFF ALONG D440 — TURN O AND ALONG RI 02, TURN LEFT INTO AND ALONG B& ND ALONG BAZLEY ST — TURN RIGHT INTO AND ALO NIS SHEPSTONE ST — PICK UP AND DROP OFF NEX TURN LEFT INTO AND ALONG VOORTREKKER ST —	R 1.1 ABOVE UP TO SKOGHEIM, TURN RIGHT INTO AND ALONG D440 TO I LEFT INTO AND ALONG MARINE DR PICK UP AND DROP OFF ALONG R620 — AZLEY ST PICK UP AND DROP OFF NEXT TO PORT SHEPSTONE HOSPITAL — NG CONNOR ST, TURN LEFT INTO AND ALONG REYNOLDT ST, TURN LEFT INTO T TO PORT SHEPSTONE JUNIOR / SENIOR PRIMARY — PROCEED WITH DENNIS PICK UP AND DROP NEXT TO SUID — NATAL HIGH SCHOOL —RETURN AND TURN D ALONG RYDER ST — PICK UP AND DROP OFF NEXT TO SHOPRITE AND TOTAL					
	RETURN JOURN	EY						
		ALAKHE TOWNSHIP GENERALLY ALONG THE FORW	ARD ROUTE IN REVERSE.					
12.18		6/2 - 1.1 GAMALAKHE TO PORT SHEPSTONE						
	ALTERNATE ROU							
	WHITE CITY — P EN ROUTE — RE HIND AND PORT	FROM APPROVED TAXI RANK IN GAMALAKHE, FOLLOW ROUTE AS PER 1.1 ABOVE UP TO MARBURG, PROCEED INTO AND ALONG P464, PROCEED TO WHITE CITY — PICK UP AND DROP OFF NEXT TO COVENANT CHURCH — PROCEED INTO AND ALONG STRELITZIARD ST — PICK UP AND DROP OFF EN ROUTE — RETURN TO WHITE CITY, CROSS P464 AND JOIN PELICAN ST, TURN RIGHT ONTO ALBERSVILLE RD — PICK UP AND DROP OFF NEXT JAI HIND AND PORT SHEPSTONE SECONDARY — PROCEED WITH ALBERSVILLE RD, TURN LEFT INTO AND ALONG MEMORIAL / REYNOLDT ST, TURN RIGHT INTO AND ALONG RYDER ST INTO PORT SHEPSTONE TAXI RANK						
	OR							
	ALTERNATIVELY							
	PICK UP AND DF	OP OFF EN ROUTE - PROCEED WITH DL 014 AND TU	R 1.1 ABOVE UP TO SKOGHEIM, TURN LEFT INTO AND ALONG D247, DL 014 — JRN RIGHT INTO AND ALONG N2 — PICK UP AND DROP OFF EN ROUTE — TURN ST, TURN RIGHT INTO PORT SHEPSTONE TAXI RANK.					
	RETURN JOURN	EY						
	RETURN TO GAM	ALAKHE TOWNSHIP GENERALLY ALONG THE FORW	ARD ROUTE IN REVERSE.					

12.19 KZPRERC2741366/3 - 1.1 GAMALAKHE TO PORT SHEPSTONE ALTERNATE ROUTE 3 FROM APPROVED TAXI RANK IN GAMALAKHE TOWNSHIP, FOLLOW ROUTE AS PER 1.1 ABOVE UP TO IZOTSHA, TURN RIGHT INTO AND ALONG P55, TURN RIGHT ONTO ROUND – ABOUT, TURN LEFT ONTO SOUTH COAST TOYOTA — PICK UP A TO SOUTH COAST TOYOTA — RETURN ONTO ROUND — ABOUT, TURN RIGHT INTO AND ALONG P55 — PICK UP AND DROP OFF E LEFT INTO AND ALONG R620, TURN LEFT INTO AND ALONG UMDONI ST / HAAKON ST / SANDDUNE LN AND BACK – PICK UP AND DROP - TURN LEFT INTO AND ALONG ENTERPROSE / LALA RD, TURN RIGHT INTO AND ALONG RANGE RD, LALA RD, ALESUND RD PICK NEXT TO RADIO SUNNY SOUTH, UGU MUNICIPATITY DISASTER MANAGEMENT CENTRE – PROCEED WITH N2, TURN LEFT INTO AND RD, JOIN MITCHELL DR, PROCEED INTO AND ALONG DENNIS SHEPSTONE ST, TURN LEFT INTO AND ALONG RYDER ST, PROCEEE SHEPSTONE TAXI RANK OR ALTERNATIVELY FROM APPROVED TAXI RANK IN GAMALAKHE FOLLOW ROUTE AS PER 1.1 UP TO D916, TURN RIGHT INTO AND ALONG P200, TURN RIGH N2 — PICK UP AND DROP OFFEN ROUTE — TURN LEFT INTO AND ALONG RD PICK UP AND DROP OFF ALONG I N2 — PICK UP AND DROP OFFEN ROUTE — TURN LEFT INTO AND ALONG MAIN HARDING RD — PICK UP AND DROP OFF ALONG F INTO AND ALONG SLIPWAY ST, TURN RIGHT INTO PORT SHEPSTONE TAXI RANK. RETURN JOURNEY FROM APPROVED TAXI RANK IN PORT SHEPSTONE RETURN TO GAMALAKHE TOWNSHIP GENERALLY ALONG THE FORWARD RO 12.20 KZPRERC2741366/4 · 1.1 GAMALAKHE TO PORT SHEPSTONE ALTERNATE ROUTE 4 FROM APPROVED TAXI RANK IN GAMALAKHE, FOLLOW ROUTE AS PER 1.1 ABOVE UP TO IZOTSHA, TURN RIGHT INTO AND ALONG INTO AND ALONG ROBI TO / STRELITZIA RD / JACARANDA RD, PROCEED INTO AND ALONG STOTT ST, TURN LEFT INTO AND ALONG INTO AND ALONG ROBU TAXI RANK IN GAMALAKHE	EN ROUTE — TURN DROP OFFEN ROUTE (UP AND DROP OFF IND ALONG QUARRY D INTO PORT PICK UP AND DROP GHT INTO AND ALONG P 196, TURN LEFT
FROM APPROVED TAXI RANK IN GAMALAKHE TOWNSHIP, FOLLOW ROUTE AS PER 1.1 ABOVE UP TO IZOTSHA, TURN RIGHT INTO AND ALONG P55, TURN RIGHT ONTO ROUND ABOUT, TURN RIGHT INTO AND ALONG P55, TURN RIGHT INTO AND ALONG P55, TURN RIGHT INTO AND ALONG P55, TURN RIGHT INTO AND ALONG RE20, TURN LEFT INTO AND ALONG GRE20, TURN LEFT INTO AND ALONG RANGE RD, LALA RD, ALESUND RD PICK TURN LEFT INTO AND ALONG ENTERPROSE / LALA RD, TURN RIGHT INTO AND ALONG RANGE RD, LALA RD, ALESUND RD PICK NEXT TO RADIO SUNNY SOUTH, UGU MUNICIPALITY DISASTER MANAGEMENT CENTRE PROCEED WITH N2, TURN LEFT INTO AND ALONG RYDER TAXI RANK OR ALTERNATIVELY FROM APPROVED TAXI RANK IN GAMALAKHE FOLLOW ROUTE AS PER 1.1 UP TO D916, TURN RIGHT INTO AND ALONG LL 025 P OFF ALONG LL 025 TURN RIGHT INTO AND ALONG P55, PROCEED WITH P55 AND TURN LEFT INTO AND ALONG P200, TURN RIG N2 PICK UP AND DROP OFFEN ROUTE TURN LEFT INTO AND ALONG MAIN HARDING RD PICK UP AND DROP OFF ALONG F INTO AND ALONG SLIPWAY ST, TURN RIGHT INTO PORT SHEPSTONE TAXI RANK. RETURN JOURNEY FROM APPROVED TAXI RANK IN PORT SHEPSTONE RETURN TO GAMALAKHE TOWNSHIP GENERALLY ALONG THE FORWARD RO 12.20 KZPRERC2741366/4 - 1.1 GAMALAKHE TO PORT SHEPSTONE RETURN TO GAMALAKHE TOWNSHIP GENERALLY ALONG THE FORWARD RO IL20 KZPRERC2741366/4 - 1.1 GAMALAKHE TO PORT SHEPSTONE RETURN TO GAMALAKHE TOWNSHIP GENERALLY ALONG THE FORWARD RO IL20 KZPRERC2741366/4 - 1.1 GAMALAKHE TO PORT SHEPSTONE AS PER 1.1 ABOVE UP TO IZOTSHA, TURN RIGHT INTO AND ALONG INTO AND ALONG ROBIN RD / STRELITZIA RD / JACCARANDA RD, PROCEED INTO AND ALONG STOTT ST, TURN LEFT INTO AND ALONG INTO AND ALONG ROBIN RD / STRELITZIA RD / JACCARANDA RD, PROCEED INTO AND ALONG STOTT ST, TURN LEFT INTO AND ALONG INTO AND ALONG ROBIN RD / STRELITZIA RD / JACCARANDA RD, PROCEED INTO AND ALONG STOTT ST, TURN LEFT INTO AND ALONG INTO AND ALONG ROBIN RD / STRELITZIA RD / JACCARANDA RD	EN ROUTE — TURN DROP OFFEN ROUTE (UP AND DROP OFF IND ALONG QUARRY D INTO PORT PICK UP AND DROP GHT INTO AND ALONG P 196, TURN LEFT
TURN RIGHT INTO AND ALONG P55, TURN RIGHT ONTO ROUND – ABOUT, TURN LEFT ONTO SOUTH COAST TOYOTA – PICK UP A TO SOUTH COAST TOYOTA – RETURN ONTO ROUND – ABOUT, TURN RIGHT INTO AND ALONG P55 – PICK UP AND DROP OFF E LEFT INTO AND ALONG RE20, TURN LEFT INTO AND ALONG UMDONI ST / HAAKON ST / SANDDUNE LN AND BACK – PICK UP AND D – TURN LEFT INTO AND ALONG ENTERPROSE / LALA RD, TURN RIGHT INTO AND ALONG RANGE RD, LALA RD, ALESUND RD PICK NEXT TO RADIO SUNNY SOUTH, UGU MUNICIPALITY DISASTER MANAGEMENT CENTRE – PROCEED WITH N2, TURN LEFT INTO AND RD, JOIN MITCHELL DR, PROCEED INTO AND ALONG DENNIS SHEPSTONE ST, TURN LEFT INTO AND ALONG RYDER ST, PROCEED SHEPSTONE TAXI RANK OR ALTERNATIVELY FROM APPROVED TAXI RANK IN GAMALAKHE FOLLOW ROUTE AS PER 1.1 UP TO D916, TURN RIGHT INTO AND ALONG LL 025 – P OFF ALONG LL 025 – TURN RIGHT INTO AND ALONG P55, PROCEED WITH P55 AND TURN LEFT INTO AND ALONG BL20, TURN RIG N2 – PICK UP AND DROP OFFEN ROUTE – TURN LEFT INTO AND ALONG MAIN HARDING RD – PICK UP AND DROP OFF ALONG F INTO AND ALONG SLIPWAY ST, TURN RIGHT INTO PORT SHEPSTONE TAXI RANK. RETURN JOURNEY FROM APPROVED TAXI RANK IN PORT SHEPSTONE RETURN TO GAMALAKHE TOWNSHIP GENERALLY ALONG THE FORWARD RO 12.20 KZPRERC2741366/4 - 1.1 GAMALAKHE TO PORT SHEPSTONE ALTERNATE ROUTE 4 FROM APPROVED TAXI RANK IN GAMALAKHE, FOLLOW ROUTE AS PER 1.1 ABOVE UP TO IZOTSHA, TURN RIGHT INTO AND ALONG INTO AND ALONG REIP ROUTE 4 FROM APPROVED TAXI RANK IN GAMALAKHE, FOLLOW ROUTE AS PER 1.1 ABOVE UP TO IZOTSHA, TURN RIGHT INTO AND ALONG INTO AND ALONG ROBIN RD / STRELITZIA RD / JACCARANDA RD, PROCEED INTO AND ALONG STOTTS T, TURN RIGHT INTO AND ALONG AND PROVED TAXI RANK IN GAMALAKHE, FOLLOW ROUTE AS PER 1.1 ABOVE UP TO IZOTSHA, TURN RIGHT INTO AND ALONG INTO AND ALONG ROBIN RD / STRELITZIA RD / JACCARANDA RD, PROCEED INTO AND ALONG STOTT ST, TURN LEFT INTO AND ALONG INTO AND ALONG ROBIN RD / STRELITZIA RD / JACCARANDA RD, PROCEED INTO AND ALONG STOTT ST, TURN LEFT INTO AND ALONG INTO AND ALONG ROBIN RD / STRELITZIA RD / JACCARANDA RD, PROCEED IN	EN ROUTE — TURN DROP OFFEN ROUTE (UP AND DROP OFF IND ALONG QUARRY D INTO PORT PICK UP AND DROP GHT INTO AND ALONG P 196, TURN LEFT
ALTERNATIVELY FROM APPROVED TAXI RANK IN GAMALAKHE FOLLOW ROUTE AS PER 1.1 UP TO D916, TURN RIGHT INTO AND ALONG LL 025 — P OFF ALONG LL 025 — TURN RIGHT INTO AND ALONG P55, PROCEED WITH P55 AND TURN LEFT INTO AND ALONG P200, TURN RIG N2 — PICK UP AND DROP OFFEN ROUTE — TURN LEFT INTO AND ALONG MAIN HARDING RD — PICK UP AND DROP OFF ALONG F INTO AND ALONG SLIPWAY ST, TURN RIGHT INTO PORT SHEPSTONE TAXI RANK. RETURN JOURNEY FROM APPROVED TAXI RANK IN PORT SHEPSTONE RETURN TO GAMALAKHE TOWNSHIP GENERALLY ALONG THE FORWARD RO 12.20 KZPRERC2741366/4 - 1.1 GAMALAKHE TO PORT SHEPSTONE ALTERNATE ROUTE 4 FROM APPROVED TAXI RANK IN GAMALAKHE, FOLLOW ROUTE AS PER 1.1 ABOVE UP TO IZOTSHA, TURN RIGHT INTO AND ALONG INTO AND ALONG ROBIN RD / STRELITZIA RD / JACARANDA RD, PROCED INTO AND ALONG STOTT ST, TURN LEFT INTO AND ALONG OMPORED TAXI RANK IN GAMALAKHE, FOLLOW ROUTE AS PER 1.1 ABOVE UP TO IZOTSHA, TURN RIGHT INTO AND ALONG INTO AND ALONG ROBIN RD / STRELITZIA RD / JACARANDA RD, PROCED INTO AND ALONG ROTT ST, TURN LEFT INTO AND ALONG OMPORED TAXI RANK IN GAMALAKHE, FOLLOW ROUTE AS PER 1.1 ABOVE UP TO IZOTSHA, TURN RIGHT INTO AND ALONG OMPORED TAXI RANK IN GAMALAKHE, FOLLOW ROUTE AS PER 1.1 ABOVE UP TO IZOTSHA, TURN RIGHT INTO AND ALONG OMPORED TAXI RANK IN GAMALAKHE, FOLLOW ROUTE AS PER 1.1 ABOVE UP TO IZOTSHA, TURN RIGHT INTO AND ALONG OMPORED TAXI RANK IN GAMALAKHE, FOLLOW ROUTE AS PER 1.1 ABOVE UP TO IZOTSHA, TURN RIGHT INTO AND ALONG OMPORED INTO AND ALONG ROBIN RD / STRELITZIA RD / JACARANDA RD, PROCEED INTO AND ALONG ROTT ST, TURN LEFT INTO AND ALONG OMPONED OMPORED TAXI RANK IN GAMALAKHE, FOLLOW ROUTE AS PER 1.1 ABOVE UP TO IZOTSHA, TURN LEFT INTO AND ALONG INTO AND ALONG ROBIN RD / STRELITZIA RD / JACARANDA RD, PROCEED INTO AND ALONG ROBIN RD / OMPONI RD OMPONED OMPORED ALONG ROBIN RD / STRELITZIA RD / JACARANDA RD, PROCEED INTO AND ALONG UMDONI RD OMPONED OMPONE	GHT INTO AND ALONG P 196, TURN LEFT
FROM APPROVED TAXI RANK IN GAMALAKHE FOLLOW ROUTE AS PER 1.1 UP TO D916, TURN RIGHT INTO AND ALONG LL 025 — P OFF ALONG LL 025 — TURN RIGHT INTO AND ALONG P55, PROCEED WITH P55 AND TURN LEFT INTO AND ALONG P200, TURN RIG N2 — PICK UP AND DROP OFFEN ROUTE — TURN LEFT INTO AND ALONG MAIN HARDING RD — PICK UP AND DROP OFF ALONG P INTO AND ALONG SLIPWAY ST, TURN RIGHT INTO PORT SHEPSTONE TAXI RANK. RETURN JOURNEY FROM APPROVED TAXI RANK IN PORT SHEPSTONE RETURN TO GAMALAKHE TOWNSHIP GENERALLY ALONG THE FORWARD RO 12.20 KZPRERC2741366/4 - 1.1 GAMALAKHE TO PORT SHEPSTONE ALTERNATE ROUTE 4 FROM APPROVED TAXI RANK IN GAMALAKHE, FOLLOW ROUTE AS PER 1.1 ABOVE UP TO IZOTSHA, TURN RIGHT INTO AND ALONG INTO AND ALONG ROBIN RD / STRELITZIA RD / JACARANDA RD, PROCEED INTO AND ALONG STOTT ST, TURN LEFT INTO AND ALONG AND DROP OFF ALONG R620 - TURN LEFT INTO AND ALONG LENA RD / HARRISON DR, TURN LEFT INTO AND ALONG UMDONI RD)	GHT INTO AND ALONG P 196, TURN LEFT
OFF ALONG LL 025 — TURN RIGHT INTO AND ALONG P55, PROCEED WITH P55 AND TURN LEFT INTO AND ALONG P200, TURN RIG N2 — PICK UP AND DROP OFFEN ROUTE — TURN LEFT INTO AND ALONG MAIN HARDING RD — PICK UP AND DROP OFF ALONG F INTO AND ALONG SLIPWAY ST, TURN RIGHT INTO PORT SHEPSTONE TAXI RANK. RETURN JOURNEY FROM APPROVED TAXI RANK IN PORT SHEPSTONE RETURN TO GAMALAKHE TOWNSHIP GENERALLY ALONG THE FORWARD RO 12.20 KZPRERC2741366/4 - 1.1 GAMALAKHE TO PORT SHEPSTONE ALTERNATE ROUTE 4 FROM APPROVED TAXI RANK IN GAMALAKHE, FOLLOW ROUTE AS PER 1.1 ABOVE UP TO IZOTSHA, TURN RIGHT INTO AND ALONG INTO AND ALONG ROBIN RD / STRELITZIA RD / JACCARANDA RD, PROCEED INTO AND ALONG STOTT ST, TURN LEFT INTO AND ALONG AND DROP OFF ALONG RE20 - TURN LEFT INTO AND ALONG LENA RD / HARRISON DR, TURN LEFT INTO AND ALONG MODNI RD	GHT INTO AND ALONG P 196, TURN LEFT
FROM APPROVED TAXI RANK IN PORT SHEPSTONE RETURN TO GAMALAKHE TOWNSHIP GENERALLY ALONG THE FORWARD RO 12.20 KZPRERC2741366/4 - 1.1 GAMALAKHE TO PORT SHEPSTONE ALTERNATE ROUTE 4 FROM APPROVED TAXI RANK IN GAMALAKHE, FOLLOW ROUTE AS PER 1.1 ABOVE UP TO IZOTSHA, TURN RIGHT INTO AND ALONG INTO AND ALONG ROBIN RD / STRELITZIA RD / JACARANDA RD, PROCEED INTO AND ALONG STOTT ST, TURN LEFT INTO AND ALONG UMDONI RD	DUTE IN REVERSE.
12.20 KZPRERC2741366/4 - 1.1 GAMALAKHE TO PORT SHEPSTONE ALTERNATE ROUTE 4 FROM APPROVED TAXI RANK IN GAMALAKHE, FOLLOW ROUTE AS PER 1.1 ABOVE UP TO IZOTSHA, TURN RIGHT INTO AND ALONG INTO AND ALONG ROBIN RD / STRELITZIA RD / JACARANDA RD, PROCEED INTO AND ALONG STOTT ST, TURN LEFT INTO AND ALONG AND DROP OFF ALONG R620 - TURN LEFT INTO AND ALONG LENA RD / HARRISON DR, TURN LEFT INTO AND ALONG UMDONI RD	DUTE IN REVERSE.
ALTERNATE ROUTE 4 FROM APPROVED TAXI RANK IN GAMALAKHE, FOLLOW ROUTE AS PER 1.1 ABOVE UP TO IZOTSHA, TURN RIGHT INTO AND ALONG INTO AND ALONG ROBIN RD / STRELITZIA RD / JACARANDA RD, PROCEED INTO AND ALONG STOTT ST, TURN LEFT INTO AND ALO AND DROP OFF ALONG R620 - TURN LEFT INTO AND ALONG LENA RD / HARRISON DR, TURN LEFT INTO AND ALONG UMDONI RD	
FROM APPROVED TAXI RANK IN GAMALAKHE, FOLLOW ROUTE AS PER 1.1 ABOVE UP TO IZOTSHA, TURN RIGHT INTO AND ALONG INTO AND ALONG ROBIN RD / STRELITZIA RD / JACARANDA RD, PROCEED INTO AND ALONG STOTT ST, TURN LEFT INTO AND AL AND DROP OFF ALONG R620 - TURN LEFT INTO AND ALONG LENA RD / HARRISON DR, TURN LEFT INTO AND ALONG UMDONI RD	
INTO AND ALONG ROBIN RD / STRELITZIA RD / JACARANDA RD, PROCEED INTO AND ALONG STOTT ST, TURN LEFT INTO AND ALO AND DROP OFF ALONG R620 - TURN LEFT INTO AND ALONG LENA RD / HARRISON DR, TURN LEFT INTO AND ALONG UMDONI RD	
AND ALONG SEAWARD LN 57, KING HARON RD 5, R620, R102 —PICK UP AND DROP OFF NEXT TO PORT SHEPSTONE COUNTRY C INTO AND ALONG ABINGDON ST — PICK UP AND DROP OFF NEXT TO SPAR SUPERMARKET AND ALONG ABINGDON ST - RETURN INTO AND ALONG OLD DURBAN RD OR MGAZI AVENUE, PROCEED TO PARK RD OR TURN LEFT INTO AND ALONG MICHWOOD RD, AND ALONG MKHUHLWA RD / MDONI RD, TURN RIGHT INTO AND ALONG RETHMAN DR, R102 OR FROM RETHMAN DR. PROCEED / INTO AND ALONG COMMERCIAL RD, PROCEED AND TURN LEFT INTO AND ALONG RICHWADD RD, R102, TURN RIGHT INTO AND ALONG AIKEN ST — PICK UP AND DROP OFF ALONG AIKEN ST — TURN RIGHT INTO AND ALONG SH PICK UP AND DROP OFF ALONG P464 — PROCEED WITH P464, TURN LEFT INTO AND ALONG AIKEN ST, TURN RIGHT INTO AND ALONG ALE PICK UP AND DROP OFF EN ROUTE TURN LEFT INTO AND ALONG MEMORIAL / REYNOLDT ST, TURN RIGHT INTO AND ALONG NEL RYDER ST INTO PORT SHEPSTONE TAXI RANK.	ONG R620 — PICK UP 7, TURN RIGHT INTO 2LUB — TURN LEFT N AND TURN RIGHT N, TURN RIGHT INTO AND TURN RIGHT MOTER'S HILL — BERSVILLE RD —
RETURN JOURNEY	
FROM PORT SHEPSTONE TAXI RANK RETURN TO GAMALAKHE TOWNSHIP GENERALLY ALONG THE FORWARD ROUTE IN REVER	RSE.
12.21 KZPRERC2741366/5 - 1.1 GAMALAKHE TO PORT SHEPSTONE	
ALTERNATE ROUTE 5	
FROM APPROVED TAXI RANK IN GAMALAKHE TOWNSHIP, FOLLOW ROUTE AS PER 1.1 ABOVE UP TO IZOTSHA, TURN RIGHT INTO PROCEED WITH P55, TURN LEFT INTO AND ALONG R61, EXIT FREEWAY AT MARBURG, TURN LEFT INTO AND ALONG N2, TURN LE P196, TURN LEFT INTO AND ALONG PROTEA ST, CROSS P464, PROCEED INTO AND ALONG DAIRY ST, TURN RIGHT INTO AND ALONG OCAN VIEW TO RA ENGAR PRIMARY — PICK UP AND DROP OFF EN ROUTE — RETURN AND TURN ALONG CRESCENT ST, CROSS P464, TURN LEFT INTO AND ALONG DEEP VALE RD / ANDREASON ST — PICK UP AND DROP OFF A ST — TURN RIGHT INTO AND ALONG MEMORIAL ST / REYNOLDT ST / P196 / MANDELA EXTENSION AND RYDER ST INTO PORT SH	EFT INTO AND ALONG ONG FRIESLAND DR, N LEFT INTO AND ALONG ANDREASON
RETURN JOURNEY	
RETURN TO GAMALAKHE TOWNSHIP GENERALLY ALONG THE FORWARD ROUTE IN REVERSE.	
12.22 KZPRERC2742493 - 1.4 GAMALAKHE TO MARGATE	
ALTERNATE ROUTE 1	
FORWARD JOURNEY	
FROM APPROVED TAXI RANK IN GAMALAKHE, FOLLOW ROUTE AS PER 1.4 ABOVE UP TO D916, TURN LEFT INTO AND ALONG D10 TURN LEFT INTO AND ALONG D916 — PICK UP AND DROP OFF AT GUGULETHU, SANGWENI, OKHALWENI, ENSANGWINI,EMQOLOI KWAMADLALA — TURN RIGHT INTO AND ALONG A2407, A2408, A2409, A2410 AND A2413, RETURN AND PROCEED INTO AND ALON INTO AND ALONG L1025 — PICK UP AND DROP OFF EN ROUTE PROCEED AND TURN RIGHT INTO AND ALONG P55, R620 PICK UP A ALONG R620, TURN LEFT INTO AND ALONG MARINE DR — TURN RIGHT INTO AND ALONG UPLANDS / ERASMUS ST— PICK UP ANI TO PAVILLION AND MARGATE POLICE STATION — TURN LEFT INTO AND ALONG R620, TURN LEFT INTO EMOYENI TAXI RANK OR / FROM APPROVED TAXI RANK IN GAMALAKHE, FOLLOW ROUTE AS PER 1.4 ABOVE UP TO P55 (SOUTH COAST MALL), TURN RIGH BUCKINGHAM RD, TURN LEFT INTO AND ALONG MITCHELL / GREY / QUEEN ST, TURN RIGHT INTO AND ALONG BUGLE RD, TURN I LONG BEACH ST, TURN RIGHT INTO AND ALONG R620 — PICK UP AND DROP OFF ALONG R620 PROCEED WITH R620, TURN LEFT RANK.	MBENI, AND NG D916, TURN LEFT AND DROP OFF ID DROP OFF NEXT ALTERNATIVELY IT INTO AND ALONG LEFT INTO AND A
RETURN JOURNEY	
RETURN TO GAMALAKHE GENERALLY ALONG THE FORWARD ROUTE IN REVERSE.	

		transport Department: Transport Province of KwaZulu-Natal		GAZETTE LGKZNG46-2023-FEB REGION: ALL	
12.23	KZPRERC27424	93/2 - 1.4 GAMALAKHE TO MARGATE			
	ALTERNATE RO	UTE 3			
	FORWARD JOU	RNEY			
	FROM APPROVED TAXI RANK IN GAMALAKHE, FOLLOW ROUTE AS PER ROUTE 1.4 ABOVE UP TO LAMALIA, TURN RIGHT INTO AND ALONG LEFT INTO AND ALONG WINGATE AVE, TURN RIGHT INTO AND ALONG ALEXANDER AVE, TURN RIGHT INTO AND ALONG JELLICOE / TEDDE PICK UP AND DROP OFF EN ROUTE — TURN LEFT INTO AND ALONG FREDER RD, TURN RIGHT INTO AND ALONG VAN RIEBEECK ST 5 LEFT INTO AND ALONG BONZAIER ST 20, TURN RIGHT INTO AND ALONG FREDERICK RD 79, 49, 26, TURN LEFT INTO AND ALONG VAN RIEBEECK ST 5 LEFT INTO AND ALONG LOUIS BOTHA 8 TO LEONARD RD 53, TURN LEFT INTO AND ALONG SHEPSTONE AVE — PICK UP AND DROP OFF ME SEASLOPE, MARGATE SPORT'S SCHOOL - TURN LEFT INTO AND ALONG LAWENSKI DR, TURN RIGHT INTO AND ALONG O'RELLY RD, TURN AND ALONG HARCOURT ST, TURN LEFT INTO AND ALONG KRUGER RD, TURN LEFT INTO AND ALONG BROWN'S RD, AND BACK TURN RIGH ALONG STEYNS RD, PROCEED TO MOURANTE RD, TURN RIGHT INTO AND ALONG WINDSOR AVE 1 TO ELGIN PL. CARLISE CRESC, TUR INTO AND ALONG TURNBULL RD — PICK UP AND DROP OFF EN ROUTE — CROSS R820 AND JOIN NATIONAL RD 197, 185 TO MARINE DR 15 TURN LEFT INTO AND ALONG MARTINE DR OR ALTERNATIVELY TURN LEFT INTO AND ALONG HOMESTEAD RD, TURN LEFT INTO AND ALONG YELL Y RD. TURN RIGHT INTO AND ALONG WARTSKI / LAWENSKI DR 63, TURN RIGHT INTO AND ALONG WINDSOR AVE 1 TO ELGIN PL. CARLISE CRESC, TUR INTO AND ALONG TURNBULL RD — PICK UP AND DROP OFF EN ROUTE — CROSS R820 AND JOIN NATIONAL RD 197, 185 TO MARINE DR 15 TURN LEFT INTO AND ALONG MARINE DR OR ALTERNATIVELY TURN LEFT INTO AND ALONG HOMESTEAD RD, TURN LEFT INTO AND ALONG 29, RIDGE RD 9, 1, TURN LEFT INTO AND ALONG CHURCHILL RD 60, TURN LEFT INTO AND ALONG BRASMUS RD 5, 45, TURN LEFT INTO AND 29, RIDGE RD 9, 1, TURN LEFT INTO AND ALONG CHURCHILL RD 60, TURN LEFT INTO AND ALONG BRASMUS RD 5, 45, TURN LEFT INTO ANN R620 — PICK UP AND DROP OFF NEXT TO PICK N PAY — TURN LEFT INTO EMOYENI TAXI RANK.				
	RETURN ROUTE	Ξ			
12.24		MALAKHE GENERALLY ALONG THE FOF 93/3 - 1.4 GAMALAKHE TO MARGATE	RWARD ROUTE IN REVERSE.		
12.24	-				
	ALTERNATE RO				
	INTO AND ALON PROCEED WITH LOCK, TURN LE ONTO QUARRY R620 — PICK UF UPLANDS / ERA PICK UP AND DI RETURN JOURN	ED TAXI RANK IN GAMALAKHE, FOLLOW IG P520, TURN RIGHT INTO AND ALONG I MZOBE RD, TURN LEFT INTO AND ALO FT ONTO LINKS RD / TEDDER AVE, PRO RD — PICK UP AND DROP OFF AT EXTE 2 AND DROP OFF ALONG R620 - TURN L SMUS RD — PICK UP AND DROP OFF NI ROP OFF NEXT TO PICK N PAY — TURN NEY	D337, PROCEED TO MZOBE RD — PICK UP AN NG D337 / P520, TURN RIGHT INTO AND ALONG CEED AND TURN LEFT ONTO ALEXANDER AVE INSION 8 — RETURN AND TURN LEFT INTO AN EFT INTO AND ALONG MARINE DR — PICK UP A EXT TO PAVILLION AND MARGATE POLICE STA	3 P200, TURN LEFT INTO AND ALONG BOBBY E, TURN RIGHT ONTO WINGATE AVE, TURN LEFT D ALONG SEASLOPE RD, TURN RIGHT ONTO ND DROP OFF EN ROUTE — TURN RIGHT ONTO INTON — TURN LEFT INTO AND ALONG R620 —	
12.25	KZPRERC27424	93/4 - 1.4 GAMALAKHE TO MARGATE			
	ALTERNATE RO	UTE 5			
	FORWARD JOU	RNEY			
FROM GAMALAKHE TAXI RANK, FOLLOW ROUTE AS PER 1.4 UP TO L LUSTRE PLATING, EZINSIMBINI, AND CHRISTIAN COLLEGE TURN LEF PIONEER RD, TURN LEFT INTO AND ALONG JULIA RD, TURN RIGHT II CRANE RD, TURN LEFT INTO AND ALONG CAPTAIN DAVIES RD, TURN SETTLERS RD, RETURN TO CAPTAIN DAVIES RD, TURN IGHT INTO TO CHIDDINGSTONE RD, RETURN TO PIONEER RD, TURN LEFT INTO RIGHT INTO AND ALONG P200, TURN LEFT INTO AND ALONG R620 / M			EGE TURN LEFT INTO AND ALONG PIONEER RE TURN RIGHT INTO AND ALONG CHARLES ADAM /IES RD, TURN RIGHT INTO AND ALONG HALST I RIGHT INTO AND ALONG JOHN CAVE RD — PI RN LEFT INTO AND ALONG P35 - PICK UP AND I) / TOMLEY RD / KEMBLE RD, PROCEED TO (S RD, TURN LEFT INTO AND ALONG JOHN TERD RD, TURN LEFT INTO AND ALONG ICK UP AND DROP OFF EN ROUTE — PROCEED DROP OFF EN ROUTE- PROCEED AND TURN	
	RETURN JOURN				
12.26		MALAKHE GENERALLY ALONG THE FOR 91 - 1.2 GAMALAKHE TO PORT SHEPST			
12.20	FORWARD JOU				
	FROM APPROVI ROUTE PROCEI AND ALONG OFF FREEWAY AT M TURN RIGHT IN ALONG WINGAT AND DROP OFF MIDDLE SCHOC WARTSKI DR — OFF NEXT TO S — OFF NEXT TO S — PROCEED OFF AND DROP OFF	ED TAXI RANK IN GAMALAKHE, TURN RI ED TO MZOBE RD, TURN LEFT INTO AND IARRY RD (EXTENSION 8) — PICK UP AI EN ROUTE — RETURN AND PROCEED I ARBURG, TURN LEFT INTO AND ALONG TO PORT SHEPSTONE TAXI RANK OR AI F AVENUE, TURN LEFT INTO AND ALON EN ROUTE — TURN LEFT INTO AND ALON EN ROUTE — TURN LEFT INTO AND ALON EN ROUTE — TURN LEFT INTO AND ALON PICK UP AND DROP OFF NEXT TO SEA: IARGATE POLICE STATION AND PAVILLI A IGHT INTO AND ALONG R620 — PICK OUTH COAST TOYOTA — RETURN AND ITH P55, TURN LEFT INTO AND ALONG R620 MICH NEXT TO PICK N PAY — TURN LEFT INTO NEXT TO PICK N PAY — TURN LEFT INT	D ALONG D337, P520, P200, TURN RIGHT INTO A ND DROP OFF EN ROUTE — RETURN AND TUR WITH QUARRY RD, TURN LEFT INTO AND ALON N2, P196 — PICK UP AND DROP OFF ALONG P ITERNATIVELY FOLLOW ROUTE AS PER 1.2 AE IG ALEXANDER AVENUE, TURN RIGHT INTO AN ONG ROOSEVELDT ST / CHRISTOPHER ST / LIC S BOTHA AVENUE, TURN RIGHT INTO AND ALC SIOPE, MARGATE HOSPITAL, CHECKERS — PR ON – TURN LEFT INTO AND ALONG UPLANDS I UP AND DROP OFF ALONG R620 — TURN LEFT TURN RIGHT INTO AND ALONG P55 — PICK UP R620 — PICK UP AND DROP OFF ALONG R620 – O AND ALONG AIKEN ST — PICK UP AND DRO	DNG WARTSKI / LAWENSKI DR, PROCEED WITH KOCEED TO ERASMUS ST — PICK UP AND DROP RD, MARINE DR— PICK UP AND DROP OFF EN T INTO AND ALONG P55 — PICK UP AND DROP P AND DROP OFF NEXT TO SOUTH COAST MALL – TURN RIGHT INTO AND ALONG R102 — PICK UP	

		transport Department: Transport Province of KwaZulu-Natal		GAZETTE LGKZNG46-2023-FEB REGION: ALL
12.27	KZPRERC27427	38 - 1.3 GAMALAKHE TO PORT SHEPSTON	E	
	FORWARD JOUI	RNEY		
	PROCEED TO D AVENUE / QUAR JOIN R61, EXIT I —TURN LEFT IN GAMALAKHE, F(ALONG ALEXAM AVENUE — TURI / WARTSKI DR— DROP OFF NEX SHOPRITE, PRIC DR — TURN RIG TRADE DEPOT, ALONG PPOT, NAND TI RETURN AND TI RTURN AND TI INTO AND ALON BAZLEY ST — P DENNIS SHEPS WITH RYDER ST	2125 WHICH BECOMES P482, PROCEED T RRY RD — PICK UP AND DROP OFF AT EXI RRY RD — NICK UP AND DROP OFF AT EXI REEWAY AT MARBURG, TURN LEFT INTO ITO AND ALONG SLIPWAY RD TURN RIGHT ULOW ROUTE AS PER 1.3 ABOVE UP TO IDER AVENUE, TURN RIGHT INTO AND ALU N RIGHT INTO AND ALONG LINKS RD, TUR PICK UP AND DROP OFF AT SEASLOPE / T TO MARGATE POLICE STATION / PAVILIC E AND PRIDE — TURN LEFT INTO AND AL SHT INTO AND ALONG R620, PROCEED WI BIRD PARK, UVONGO, ST MICHAEL ON RN LEFT ONTO ROUND — ABOUT, TURN RN LEFT ONTO ROUND — ABOUT, TURN IF55, TURN LEFT INTO AND ALONG R620. IG BAZLEY ST — PICK UP AND DROP OFF ICK UP AND DROP OFF ALONG BAZLEY IT NURN LEFT INTO AND ALONG R TONE ST. TURN LEFT INTO AND ALONG R I INTO PORT SHEPSTONE TAXI RANK.) AND ALONG N2, TURN RIGHT INTO AND ALON I INTO PORT SHEPSTONE TAXI RANK OR ALTE QUARRY RD, TURN RIGHT INTO AND ALONG W DNG JELLICOE / TEDDER AVENUE — PICK UP / N LEFT INTO AND ALONG BOBBY LOCK, LOUIS MARGATE HOSPITAL / CHECKERS — PROCEE DN — TURN LEFT INTO AND ALONG UPLANDS] ONG MARINE DR, PROCEED WITH MARINE DR TH R620 PICK UP AND DROP OFF ALONG R620 – SEA, ABRIE SPIES, ESKOM, SHELLY BEACH.] RIGHT INTO AND ALONG P55 — PICK UP AND D RIGHT INTO AND ALONG F50 — TUI NEXT TO PORT SHEPSTONE HOSPITAL — RET	20, TURN LEFT INTO AND ALONG WINGATE ND ALONG WINGATE AVENUE / SEASLOPE RD, IG P196 — PICK UP AND DROP OFF EN ROUTE ERNATIVELY FROM APPROVED TAXI RANK IN INGATE AVENUE, TURN LEFT INTO AND ND DROP OFF ALONG JELLICOE / TEDDER BOTHA AVENUE, TURN RIGHT INTO LAWENSKI D INTO AND ALONG ERASMUS RD PICK UP AND RD — PICK UP AND DROP OFF NEXT TO = PICK UP AND DROP OFF ALONG MARINE IE CROSSROADS, SPAR SUPERMARKET, PROCEED WITH R620, TURN LEFT INTO AND ROP OFF NEXT TO SOUTH COAST MALL — RN RIGHT INTO AND ALONG R102, TURN LEFT TURN AND TURN LEFT INTO AND ALONG IC ARTHUR ST, TURN RIGHT INTO AND ALONG
12.28	KZPRERC27428	36 - 1.4 GAMALAKHE TO MARGATE		
	FORWARD JOUI	RNEY		
	UP AND DROP O INTO AND ALON ALONG MARINE	DFF EN ROUTE — RETURN AND LEFT INTG IG D202, TURN RIGHT INTO AND ALONG R DR— PICK UP AND DROP OFF EN ROUTE MARGATE POLICE STATION — -PICK UP A	IT INTO AND ALONG RAY NKONYENI RD, L1025) AND ALONG D2125, TURN LEFT INTO AND AL 620, PROCEED WITH R620. — PICK UP AND DR' — TURN RIGHT INTO AND ALONG UPLANDS / ND DROP OFF NEXT TO PICK N PAY - TURN LE	ONG D2125, PROCEED TO P482, PROCEED OP OFF ALONG R620 —TURN LEFT INTO AND ERASMUS ST PICK UP AND DROP OFF NEXT
	RETURN TO GA	MALAKHE TOWNSHIP GENERALLY ALONG	THE FORWARD ROUTE IN REVERSE.	
12.29	KZPRERC27429	34 - 1.8 GAMALAKHE TO MARGATE BY WA	Y OF PORT SHEPSTONE	
	FORWARD JOUI	RNEY		
	P200 — PICK UP ONTO MARINE [P196/ MAIN HAR ONTO RYDER S BAZLEY ST - PIC PICK UP & DROU OPPOSITE ZEBF RIGHT ONTO P5 MOTORS ETC - SOUTH COAST & DROP OFF AT ENKONGWEN]. RD, PROCEED C TO ALEX&ER RI COMMUTERS A' AVE 10 — PICK FLAMBOYANT A PICK UP & DROU	2 & DROP OFF AT IZOTSHA, EMNQAMULE2 DR TO PORT SHEPSTONE) SKOGHEIM - TU DDING RD/ NELSON M&LLA DR - PICK UP & TREET, TURN RIGHT ONTO DENNIS SHEP SK UP & DROP OFF OPPOSITE OGWINI WA P OFF OPPOSITE BATTERY CENTRE - RET RA, UGU REGIONAL OFFICE, NASH SERVIG 5, TURN LEFT ONTO ROUND - ABOUT, PR PICK UP & DROP OFF OPPOSITE SOUTH (MALL PICK UP & DROP OFF ZONE - PICK L SHELLY BEACH, OPPOSITE SOUTH (SHELLY BEACH, OPPOSITE SOUTH (SHELLY BEACH, OPPOSITE SOUTH (SHELLY BEACH, OPPOSITE DR PICK UP & SNTO WARTSK/ LAWENSKI DR, TURN LEFT 0, TURN RIGHT ONTO WINGATE AVE/ SEA NUTO WARTSK/ LAWENSKI DR, TURN LEFT 0, TURN RIGHT ONTO WINGATE AVE/ SEA MATTLE RD, FIR AVE, TURN RIGHT TO JELLICOE / TEDDER ST, TURN LEFT C POFF OPPOSITE MARGATE MIDDLE SCHO	2WENI (OR ALTERNATIVELY TURN RIGHT ONTO JRN RIGHT ONTO N2 AT MARBURG - PICK UP & DROP OFF OPPOSITE BATES, MARBURG CLIN STONE/ MITCHELL DR, TURN LEFT ONTO ARTI TER SUPPLY, HIBISCUS & PORT SHEPSTONE URN TO BAZLEY ST, TURN RIGHT ONTO R102, CE STATION, MAC DONALD FARM, DAWN VIEW OCEED TO SOUTH COAST TOYOTA, BMW, HIN 20AST TOYOTA - RETURN & TURN LEFT ONTO P & DROP OFF - RETURN & TURN LEFT ONTO F BAY, ST MICHAEL'S ON SEA, SPAR SUPERM DROP OFF IN MARGATE TOWN TURN RIGHT ONTO SLOPE RD, TURN LEFT ONTO EXTENSION &/U IN TO WINGATE AVE, CROSS WINGATE AVE ON — TURN LEFT ONTO BAUHANIA AVE 15, TURN ONTO BAUHANIA AVE, TURN LEFT ONTO WING NITO PETER ST/ CHRISTOPHER ST/ PAUL RD / DOLT TURN LEFT ONTO LOUIS BOTHA AV	L DROP OFF AT MARBURG - TURN LEFT ONTO IIC, BP GARAGE, TAJ HOTEL - TURN RIGHT TURS TJ: CONNOR ST, TURN RIGHT ONTO HOSPITAL, TURN LEFT ONTO COOLEY ST - TURN LEFT ONTO RE20 - PICK UP & DROP OFF , BEACH TERMINUS, MYOLA, DR INN - TURN O, PG GLASS, SIGNL&, MIDAS, GENERAL , TURN RIGHT ONTO PS5 - TURN LEFT ONTO P55, TURN RIGHT ONTO MARINE DR - PICK UP IARKET, UVONGO BIRD PARK, MANABA, DNTO UPL&S RD, TURN RIGHT ONTO ERASMUS JELLICOE/ TEDDER ST, PROCEED STRAIGHT UARRY RD - PICK UP & DROP OFF ITO BAUHANIA AVE 45, TURN LEFT ONTO FIR LEFT ONTO ALEX&ER RD,
12.30	KZPRERC27430	32 - 1.6 GAMALAKHE TO PORT SHEPSTON	E	
	FORWARD JOUI			
	FROM MARGATI RIGHT ONTO UP WARTSKI DRIVE AVE, TURN LEF LEFT INTO & ALL QUARRY RD, TL AVE TURN RIGH ALONG TEDDEF SEASLOPES, M/ DR TURN RIGHT DROP NEXT TO CONNOR ST, TL SHEPSTONE JU	E, MARGATE - GAMALAKHE TAXI ASSOCIA PL&S / ERASMUS RD - PICK UP COMMUTE E - PICK UP & DROP OFF NEXT TO PICK N IT INTO & ALONG ALEX&ER AVE - PICK UP ONG QUARRY RD, PROCEED TO EXT 8 PIO JRN RIGHT INTO & ALONG WINGATE AVE, IT INTO & ALONG LOUIS BOTHA AVE, TUR RAVE, TURN RIGHT INTO & ALONG ROOSI ARGATE HOSPITAL, SHOPRITE, PROCEED INTO & ALONG R820 - PICK UP & DROP C PORT SHEPSTONE HIGH SCHOOL, PORT JRN LEFT INTO & ALONG REVNOLDT ST. NIOR / SENIOR PRIMARY / SUID NATAL HI	GAMALAKHE TAXIS PROCEED TO MARGATE U TION'S TAXIS, PICK UP PASSENGERS FROM M RS OPPOSITE PRICE & PRIDE, SHOPRITE, MAR PAY, - TURN LEFT ONTO ROOSEVELDT ST, TUI & DROP OFF EN ROUTE - TURN RIGHT INTO & CXUP & DROP OFF BEYOND / AT OR NEAR THE TURN LEFT INTO & ALONG ALEX&ER AVE, TUF N RIGHT INTO & ALONG BOBBY LOCK, TURN R SVELDT ST, PROCEED INTO & ALONG WARTSK TO ERASMUS ST, TURN LEFT INTO & ALONG IFF ALONG R620 TURN RIGHT ONTO R102, TUF SHEPSTONE / HIBISCUS HOSPITAL, UGU WATT URN LEFT INTO & ALONG DENNIS SHEPSTONE A DR, TURN RIGHT INTO PORT SHEPSTONE TA	IGATE POLICE STATION, PROCEED TO RN RIGHT INTO & ALONG TEDDER/ JELLICOE ALONG SEASLOPES/ WINGATE AVE, TURN TESTING GROUND, RETURN STILL USING RN RIGHT INTO & ALONG JELLICOE / TEDDER IGHT ONTO LINKS RD, TURN LEFT INTO & LI DR PICK UP & DROP OFF NEXT TO UPL&S RD TURN LEFT INTO & ALONG MARINE RN LEFT INTO & ALONG BAZLEY ST PICK UP & EST - PICK UP & DROP OFF OPPOSITE PORT ST, TURN LEFT INTO & ALONG RYDER ST,

		transport Department: Transport Province of KwaZulu-Natal		GAZETTE LGKZNG46-2023-FEB REGION: ALL		
	Anniisetian Num			Gazette Number: LGKZNG46-2023-FEB		
1) 3)	Applicant: TS M ID NO. 79072852		2) 4)	Applicant Address: P.O BOX 1850 MARGATE 4275		
5)	Existing Licence ID NO. NOT APP	e Holder: NOT APPLICABLE PLICABLE	6)	Existing Licence Holder Address: NOT APPLICABLE		
7)	Type of applicat	tion: NEW OPERATING LICENCE	8)	Operating Licence Number: NOTAVAILABLE		
9)	Vehicle Type: M		10)) 1 X 15 (SEATED) + 0 (STANDING)		
11)	Region: UGU-O	GWINI				
12.1	PORT EDWARD GCILIMA AND TO STORE D1095 G LEFT TO D1092 ROAD, DELIHLA	DWARDS MARGATE TAXI RANK PROCEED WI RAVEL XOLO SERVICE GRAVEL ROAD PROCE NKONENI, TURN AROUND AT NKONENI / TUTL ZO TAXI RANK, TURN AROUND SAME ROUTE	AREA, PORT EDWAR I'H GRAVEL ROAD -PE EED ALONG TOWARE JKA TAXI RANK, TURI BACK.	RD / IZINGOLWENI TAR ROAD, TURN RIGHT PENDUKA TOWARDS PENDUKA MANZAMHLOPHE GRAVEL ROAD PROCEED PASS JABULANI DS GDILIMA, KWAMKHIZA STORE - DROP OFF AND PICK UP TURN RN RIGHT - OKHUSHWINI GRAVEL ROAD - THOKOTHE ROAD - SERVICE		
12.2	2206EO2206EZ00194263 - GCILIMA TO MARGATE GCILIMA TAXI RANK. FROM GCILIMA R-D MARGATE, SERVICE TURN LEFT NKAMPINI-MBAMBI HIGH SCHOOL PICK UP DROP OFF MQADI STOPPING ZONE, TURN RIGHT D203- BHOKODISA, STOP AT MHLABULUNGILE SCHOOL, THANDOKUHLE STORE/SHAKA STORE DROP OFF AND PICK UP, PROCEED ALONG D203, TURN LEFT R61 TOWARDS MARGATE, TURN LEFT AT RAMSGATE TURN OFF, TURN RIGHT AT ALFORD AVENUE, TURN LEFT IN MARINE DRIVE, TURN INTO EMOYENI TAXI RANK, RETURN SAME BACK TO GCILIMA.					
12.3	2206E02206EZ00194265 - 8.GCILIMA ROUTE TO MARGATE. FROM GCILIMA TAXI RANK, GCILIMA ROAD, MARGATE SERVICE TURN LEFT NKAMPINI MBAMBI HIGH SCHOOL PICK UP AND DROP OFF, MQADI STOPPING ZONE TURN RIGHT D203 BHOKODISA, STOP AT MHLABULUNGILE SCHOOL, THANDOKUHLE / SHAKA STORE DROP OFF AND PICK UP, PROCEED ALONG D203, TURN LEFT AT R61 TOWARDS MARGATE, TURN LEFT AT RAMSGATE TURN OFF, TURN LEFT IN MARINE DRIVE, TURN RIGHT INTO EMOYENI TAXI RANK, AND RETURN OPPOSITE ROUTE BACK.					
12.4	2206EV2206EZ00055166 - GCILIMA TO MARGATE					
	ZONE, TURN RIC D203, TURN LEF	GHT D203 - BHODISA, STOP AT MHLABULUNG	ILE SCHOOL, THAND	II - MBAMBI HIGH SCHOOL PICK UP AND DROP OFF, MQADI STOPPING DOKUHLE / SHAKA STORE DROP OFF AND PICK UP PROCEED ALONG FF, TURN RIGHT AT ALFORD AVENUE, TURN LEFT IN MARINE DRIVE,		
12.5	2206EV2206EZ00194264 - MVUTSHINI TO MARGATE. FROM MVUTSHINI STAR POINTS TAXI RANK, PROCEED WITH GRAVEL ROAD TO MANKUNTSHANE PICK UP AT MBHELE BUS STOP, TURN RIGHT TO D1091 AT BANGUNI STORE PICK UP BANGUNI STORE, PROCEED THEN TURN LEFT INTO GRAVEL ROAD OATLANDS TOWARDS GAMALAKHE, TURN RIGHT INTO FASCADALE ROAD TO RAMSGATE PICK UP AND DROP OFF RAMSGATE TURN LEFT WITH R620 TO MARGATE-PROCEED WITH MARINE					
12.6	DRIVE TURN RIGHT TO MARGATE TAXI RANK, SAME ROUTE BACK TO MVUTSHINI. 2206EZ2100CY00055167 - GCILIMA TO MARGATE TAXI RANK FROM MARGATE TAXI RANK TURN LEFT IN R61 MARINE DRIVE PROCEED ON THE R61 TOWARDS RAMSGATE, USE OLD RAMSGATE ROAD - ROAD AT SOUTHBROOM, TURN RIGHT INTO BUSHY VALE NO.1 PROCEED ON GRAVEL ROAD COME OUT AT BUSHY VALE NO.3 D337 - MARINA BEACH, PICK UP AT GCILIMA PHATHWA HIGH SCHOOL, TURN ON THE R102MARINA BEACH, PICK AND DROP OFF ZONE AT SOUTHBROOM, TURN LEFT ON THE R102 TO					
		KE RAMSGATE TURN OFF ON TOLL ROAD, TU		RD AVENUE, TURN LEFT IN R61 MARINE DRIVE TURN RIGHT INTO		
12.7		0055168 - MVUSHINI TO MARGATE				
	MVUSHINI ROUTE TURN LEFT INTO MARINE DRIVE, PROCEED STRAIGHT INTO MARINE DRIVE, TURN RIGHT INTO FASCADALE ROAD TURN RIGHT INTO GRAVEL ROAD - OATSLANDS - TOWARDS GAMALAKHE, TURN RIGHT INTO D1097, TURN LEFT INTO D1091 AT BUNGANI STORE PROCEED STRAIGHT INTO GRAVEL ROAD, PICK UP AND DROP OFF AT THE STAR POINTS RANK, MVUTSHINI STOP - OFF AND PICK UP, WILTON ROAD - PROCEED LEFT STOP AT MBHELE STOP - PICK UP AND DROP OFF POINTS, TURN RIGHT MANKUTSHANE ROAD GRAVEL, TURN AROUND AT MANKUTSHANE RANK SAME ROUTE BACK TO MARGATE.					
12.8	2206FG21008S1	0055171 - PORT EDWARD TO PORT SHEPSTO	NE			
	FROM TAXI RANK TURN RIGHT IN MARINE DRIVE - R61, PROCEED WITH MARINE DRIVE TOWARDS SHELLEY BEACH, MANABA PICK UP ON MARINE DRIVE - GOLDEN MOON, DROP OFF IN MARINE DRIVE - UVONGO BUS STOP UVONGO - MARINE DRIVE PICK UP AND DROP OFF AT ST. MICHAEL-ON- SEA PROCEED MARINE DRIVE R61 TOWARDS SHELLY BEACH, STOP AT ABRIE SPIES MARINE DRIVE AT PICK UP AND DROP OFF AT ST. MICHAEL-ON- SEA PROCEED MARINE DRIVE R61 TOWARDS SHELLY BEACH, STOP AT ABRIE SPIES MARINE DRIVE AT PICK UP AND DROP OFF AT OLD WITH MARINE DRIVE, STOP AND PICK UP IN MARINE DRIVE (DL DRIVE-IN), PROCEED WITH MARINE DRIVE-PICK UP AND DROP OFF AT OLD MCDONALDS FARM, STOP AND DROP OFF AT PORT SHEPSTONE TECHNIKON PROCEED WITH THE R61 - TURN RIGHT AT QUARRY ROAD INTERSECTION, TURN LEFT IN BAZELY ROAD, TURN LEFT IN CONNER STREET, TURN RIGHT IN MCARTHUR STREET, TURN RIGHT IN DENNIS SHEPSTONE, TURN LEFT IN PARE TACROSS NELSON MANDELA DRIVE INTO PORT SHEPSTONE TAXI RANK SAME ROUTE BACK.					
12.9	2206FG22067A0	0194261 - PORT EDWARD TO PORT SHEPSTO	NE			
	2206FG22067A00194261 - PORT EDWARD TO PORT SHEPSTONE FROM PORT EDWARD TAXI RANK TURN RIGHT TO THE ROBOT, AT THE ROBOT TURN LEFT TO R61 AND PROCEED WITH R61 TOWARDS MUNSTER PICK UP AND DROP OFF AT MUNSTER, PROCEED TO TRAFALGAR PICK UP AND DROP OFF AND PROCEED TOWARDS SAN LAMEER PICK UP AND DROP OFF MARINA BEACH PROCEED TOWARDS SOUTHBROOM BUS STOP PICK UP AND DROP. PROCEED STRAIGHT WITH R61, TURN LEFT TO ALFORD ROAD AND TURN RIGHT WITH ALFORD TO R620, PROCEED WITH R620 MARINE DRIVE TO MANABA PICK UP AND DROP OFF AT MANABA BUS STOP, PROCEED WITH MARINE DRIVE UVONGO PICK UP AND DROP OFF UVONGO BUS STOP, PROCEED TO ST MICHAELS PICK UP AND DROP OFF AT ST MICHAELS, PROCEED TO SHELLY BEACH STOP AT ABRI SPIES PICK UP AND DROP OFF, PROCEED WITH MARINE DRIVE TOWARDS MC DONALDS FARM STOP AND DROP OFF PORT SHEPSTONE TECHNIKON PROCEED WITH R61TURN RIGHT AT QUARRY ROAD INTERSECTION TURN LEFT IN BAZLEY ROAD TURN LEFT INTO CORNNER ROAD TURN RIGHT IN MC ARTHUR STREET TURN RIGHT IN DENNIS SHEPSTONE TURN LEFT IN RYDER STREET ACROSS NELSON MANDELA INTO PORT SHEPSTONE TAXI RANK SAME ROUTE BACK TO PORT EDWARD.(CHANGE OF STARTING POINT) AS PER THE DECISION OF THE BOARD.					

		transport Department:	GAZETTE			
		Transport Province of KwaZulu-Natal	LGKZNG46-2023-FEB REGION: ALL			
0.40						
12.10		00055162 - MARGATE TO PORT EDWARD	VILLA DEL SOL, TURN RIGHT ALFORD AVENUE 61 - TURN LEFT R61 TOLL			
	ROAD, PROCEE EDWARD, PICK THE R620 TOW	D WITH TOLL THROUGH SOUTHBHROOM,PICK UP AND I UP AND DROPOFF AT SAN LAMEER,PROCEED ON THE F	DROP OFF SOUTHBROOM, PROCEED ALONG R620 TOWARDS PORT 1620 TOWARDS TRAFALGAR, PICK AND DROP OFF AT TRAFALGAR PROCEED ON PROCEED ON THE R620 PICK UP AND DROP OFF AT IZINGOLWENI TURN			
2.11	2206FG2206FK0	00055163 - 2. PORT EDWARD /IZINGOLWENI/BRAEMER/M	ARGATE ROUTE.			
	IZINGOLWENI, T ROAD- ENKOME PROCEED TO B	TURN RIGHT - GRAVEL ROAD BRAEMAR/ NZIMANDE ROA ENI TOWARDS NZIMANDE, PROCEED ALONG PASS ENTA	D BRAEMAR ROAD, PROCEED ALONG BRAEMAR ROAD TOWARDS ND, ENKONENI STORE-DROP OFF AND PICK UP, PROCEED ALONG GRAVEL ABENI SCHOOL, PROCEED SOMBISI STORE, TURN LEFT D861 TO WOZA DWARD PROCEED PAST TONGASI SCHOOL, TONGASI TAXI RANK,BALUNA E BACK.			
12.12	FROM PORT ED BEACH, TURN L TURN RIGHT IN	EFT TOWARDS IZINGOLWENI, NZIMAKWE ROAD - TAR R	TS PROCEED R61 TOLL TOWARDS MARGATE, PROCEED R61 PAST PALM OAD PROCEED TO THE OLD MUNSTER ROAD – MUNSTER SHOPPING CENTRE, PICK UP AND DROP OFF AT GATE STORE, TONGASI ROAD D1097,TURN RIGHT LEFT TO PORT EDWARD TAXI RANK.			
2.13	2206FG2206LS1	10055170 - 8. LAMONT ROUTE - MARGATE.				
	PICK AND DROP STOP - STOP O	P OFF,MTHOMBOTHI SCHOOL STOPPING ZONE PROCEE FF AND PICK UP - DIP TANK, TURN OFF TO SERVICE RO	MONDE HIGH SCHOOL PROCEED ALONG D1091 GRAVEL ROAD, DLAMINI STOP ID ALONG TO LUDIMOLA CLINIC – PICK AND DROP OFF ZONE, LAMONG BIG AD NOMWEMABALA, TURN RIGHT TOWARDS SUNDUZA ROAD PROCEED JZA TAXI RANK USE THE SAME ROUTE BACK TO MARGATE TAXI RANK AND			
12.14	2206FG220BGG	00194259 - PORT EDWARD TO WOZA / NZIMAKWE ROUT	Ε.			
	TURN LEFT TOV	WARDS IZINGOLWENI. NZIMAKWE ROAD TARR ROAD,	T, PROCEED R61 TOLL TOWARDS MARGATE , PROCEED R61 PALM BEACH, PROCEED TO MUNSTER ROAD ?MUNSTER SHOPPING CENTRE, TURN RIGHT DROP OFF AT GATE STORE, THONGASI ROAD D1097, TURN RIGHT D0861- O PORT EDWARD TAXI RANK.			
12.15	2206FG220BGG	00194260 - PORT EDWARD - XOLO/ GCILIMA ROUTE				
	ROAD, TURN RI ROAD, PROCEE DROP OFF AND	IGHT PENDUKA TOWARDS GCILIMA AND MARGATE TAXI ED PASS JABULANI STORE D1095 GRAVEL XOLO SERVIC	NK TOWARDS XOLO ROUTE TRIBAL AREA, PORT EDWARD/ IZINGOLWENI TARR RANK, PROCEED WITH GRAVEL ROAD PENDUKA MANZAMHLOPHE GRAVEL E GRAVEL ROAD, PROCEED ALONG TOWARDS GCILIMA, KWA MKHIZE STORE ? OUND AT NKOTHANENI/THUTHUKA TAXI RANK, TURN RIGHT OKHUSHWINI RN AROUND SAME BACK.			
12.16	220BGG2206EZ00194262 - PORT EDWARD TO MARGATE.					
	PICK UP AND D DROP OFF MAR	ROP OFF AT MUNSTER, PROCEED TO TRAFALGAR PICK RINA BEACH PROCEED TOWARDS SOUTHBROOM BUS S	ROBOT TURN LEFT TO R61 AND PROCEED WITH R61 TOWARDS MUNSTER UP AND DROP OFF AND PROCEED TOWARDS SAN LAMEER PICK UP AND TOP PICK UP AND DROP OFF, PROCEED STRAIGHT WITH R61, TURN LEFT TO TH R620 TO EMOYENI TAXI RANK, SAME ROUTE BACK TO THE RANK.			
12.17	220BGG2206FG	00194258 - PORT EDWARD / BRAEMAR/IZINGOLWENI/ M/	ARGATE ROUTE			
	IZINGOLWENI, 1 ROAD – ENKON PROCEED TO B	TURN RIGHT- GRAVEL ROAD BREAMER /NZIMAKWE ROA IENI TOWARDS NZIMAKWE, PROCEED ALONG, PASS EN	RN LEFT INTO BREAMER ROAD. PROCEED ALONG BREAMER ROAD TOWARDS D, ENKONENI STORE- DROP OFF AND PICK UP, PROCEED ALONG GRAVEL TABENI SCHOOL, PROCEED SOMPISI STORE, TURN LEFT D861 TO WOZA, T EDWARD, PROCEED PASS THONGASI SCHOOL, THONGASI TAXI RANK, ME ROUTINE BACK.			
12.18	220BGY2206EZ	00194266LAMONT ROUTE- MARGATE .				
	STOP PICK UP A	AND DROP OFF, MTHOMBOTHI SCHOOL STOPPING ZON	P MLONDE HIGH SCHOOL, PROCEED ALONG D1091 GRAVEL ROAD, DLAMINI E, PROCEED ALONG TO LUDIMALA CLINIC PICK UP AND DROP OFF ZONE, D SERVICE ROAD NGWEMABALA, TURN TOWARDS SUNDUZA TAXI RANK. USE			
12.19	9 KZPRERC2807320 - PORT EDWARD TO WOZA (ALTERNATIVE ROUTE) FROM WOZA NKONENI SPORTS FIELD PROCEED TO WOZA PICK AND DROP OFF KWANDELU, PROCEED TO MSINSINI PICK AND DROP OFF, PROC ALONG D0861 TURN LEFT P60 DROP OFF KWAMHAMBULA, TURN RIGHT D1097, PROCEED ALONG PICK AND DROP AT THONGATHI BUS STOP, TUR RIGHT INTO R61, PROCEED TO LEISURE BAY PICK AND DROP, THEN PROCEED TO PORT EDWARD AT THE ROBOT TURN RIGHT TO IZINGOLWENI TURN LEFT TO PORT EDWARD TAXI RANK AND RETURN BACK USING THE SAME ROUTE.					
12.20	KZPRERC2807369 - PHENDUKA TO MARGATE FROM PHENDUKA PICK AND DROP ESIDODANENI, PROCEED ALONG WITH P732 PICK AND DROP AT MANZAMHLOPHE MPCC, PROCEED PICK AND DROP AT THOKOTHE, PROCEED PASS OKHUSHWINI, PROCEED PICK AND DROP THOLOTHE, PROCEED PICK AND DROP OFF JABULA INN, PROCEE PICK AND DROP TO SOUTHBROOM, TURN LEFT WITH R620 PICK UP AND DROP OFF AT PISTOL SALOON, PROCEED TO RAMSGATE BUS STOP PICK AND DROP, TURN RIGHT TO EMOYENI CENTRE TAXI RANK AND RETURN BACK USING THE SAME ROUTE.					
2.21	KZPRERC2807418 - BRAEMAR TO MARGATE FROM BRAEMAR STORE TURN RIGHT TO IZINGOLWENI ROAD, TURN LEFT INTO P69 PICK UP AND DROP OFF AT GATE STORE, PROCEED TO MUNSTER ROAD, T JUNCTION TURN LEFT OR RIGHT TO MUNSTER PICK AND DROP AT MUNSTER SHOPPING CENTER, THEN TURN LEFT INTO R61 BOTH JOIN R61, PROCEED PICK AND DROP PASS TRAFALGAR, SAN-LAMEER, PROCEED PICK AND DROP MARINA BEACH, SOUTHBROOM, PROCEED WITH R61 PICK AND DROP, RAMSGATE NORTH OFF RAMP PASS ALFORD ROAD, TURN LEFT INTO R620 PICK AND DROP AT RAMSGATE NORTH BUS STOP, PROCEED AND TURN RIGHT EMOYENI CENTRE TAXI RANK AND RETURN BACK USING THE SAME ROUTE.					
12.22	KZPRERC2807467 - NKONENI TO MARGATE FROM NKONENI OPPOSITE NKONENI SPORT FIELD PROCEED WITH D0861 PICK AND DROP KWANDELU, PROCEED MSINSINI TURN LEFT INTO P69 DROP OFF BHAMBULA TAXI RANK, PROCEED PICK AND DROP AT GATE STORE, PROCEED TO MUNSTER SHOPPING CENTRE, TURN LEFT INTO R61 PROCEED PICK AND DROP TRAFALGAR, PROCEED PICK AND DROP SAN-LAMEER, PROCEED PICK AND DROP MARINA BEACH, PROCEED PICK AND DROP OFF SOUTH BROOM, TURN LEFT R520 PICK AND DROP PISTOL SALOON, THEN PROCEED PICK AND DROP AT RAMSGATE BUS STOP, THEN PROCEED AND TURN RIGHT INTO EMOYENI CENTRE (MARGATE) TAXI RANK AND RETURN BACK USING THE SAME ROUTE.					
12.23	FROM KWALAT	I, PROCEED PASS SOUTHBROOM, TURN LEFT INTO R62	1 PICK AND DROP MUNSTER, TRAFALGAR, SAN-LAMEER, PICK AND DROP) PICK AND DROP PASS PISTOL SALOON, PROCEED PICK AND DROP PASS II CENTRE TAXI RANK AND RETURN BACK USING THE SAME ROUTE.			





REGION: ALL

12.24 KZPRERC2807565 - KWALATSHODA TO PORT EDWARD FROM KWALATSHODA PROCEED TO KWALATSHODA PROCEED TO KWALATSHODA ROAD, TURN RIGHT R61, PROCEED PICK AND DROP PASS MATIRSON SQUARE, PICK AND DROP ESTUARY HOTEL, PROCEED AND TURN RIGHT AT THE ROBOT TO IZINGOLWENI ROAD, PROCEED AND TURN LEFT INTO PORT EDWARD TAXI RANK AND RETURN BACK USING THE SAME ROUTE.

		transport Department: Transport Province of KwaZulu-Natal		GAZETTE LGKZNG46-2023-FEB REGION: ALL	
1)	Application Nun	nber: APP0150564	2)	Gazette Number: LGKZNG46-2023-FEB	
3)	Applicant: NF G ID NO. 81022706 Association: MH		4)	Applicant Address: P.O BOX 1988 LADYSMITH 3370	
5)	Existing Licence ID NO. NOT APF	B Holder: NOT APPLICABLE PLICABLE	6)	Existing Licence Holder Address: NOT APPLICABLE	
7)	Type of applicat	ion: NEW OPERATING LICENCE	8)	Operating Licence Number: NOTAVAILABLE	
9)	Vehicle Type: M	INIBUS	10)	1 X 15 (SEATED) + 0 (STANDING)	
11)	Region: UTHUK	ELA			
12.1	2202DH2202DH00054592 - MHLUMAYO TAXI RANK TO KWA THUSHANE FROM MHLUMAYO TAXI RANK TO KWA THUSHANE, KWANOGEJANE, MANGWENI, MHLONGAMVULA, LUDIMBI PRIMARY SCHOOL, TURN LEFT HLONYANA, STRAIGHT TO WEENEN TAXI RANK (OLU DROPPING OF PASSENGERS ALLOWED) KWAMANKANDANE, TO NTOKOZWENI PRIMARY SCHOOL, LADYSMITH ROAD, TURN LEFT EZINKANTOLO, KWA SHEZI RESIDENTS, FROM EZINKANTOLO BACK TO LADYSMITH ROAD, TURN RIGHT NHLALAKAHLE MISSION, BACK TO LADYSMITH ROAD, TURN RIGHT MAHLABATHINI RESIDENTS NEAR HADEBE RESIDENTS, BACK TO LADYSMITH ROAD, TURN LEFT TO HELPMEKAAR ROAD, TURN RIGHT TO SHEPSTONE ROAD, TURN LEFT TO FAIRDOUGH STREET TURN RIGHT TO HYDE STREET, INTO GROUP, BACK TO HYDE STREET AND FAIRDOUGH STREET, TURN LEFT TO CERTON DRIVE, TURN RIGHT TO DIAMANA STREET, CONVENT STREET (DROP OFF), TURN RIGHT TO MURCHISON STREET, TURN LEFT TO ALEXANDRA STREET, TURN RIGHT TO LYLLE STREET, TO QUEEN STREET, TO POORT ROAD, TURN LEFT BATTERY STREET TO HOSPITAL AND INTO ILLING ROAD TAXI RANK AND RETURN ALONG THE SAME ROUTE.				

		transport Department: Transport Province of KwaZulu-Nata	I		GAZETTE LGKZNG46-2023-FEB REGION: ALL			
1) 3)	Applicant: TS M ID NO. 79072852		2 4 N)	·	Gazette Number: LGKZNG46-2023-FEB Applicant Address: P.O BOX 1850 MARGATE 4275			
5)	Existing Licence Holder: NOT APPLICABLE ID NO. NOT APPLICABLE)	Existing Licence Holder Address: NOT APPLICABLE			
7)	Type of applicat	ion: NEW OPERATING LICENCE	8)	Operating Licence Number: NOTAVAILABLE			
9)	Vehicle Type: M	INIBUS	1	, 0)	1 X 15 (SEATED) + 0 (STANDING)			
11)	Region: UGU-O	GWINI						
12.1	1 2206E02206EZ00055165 - 4 PORT EDWARD / XOLO / GCILIMA ROUTE PORT EDWARD TAXI RANK TOWARDS XOLO ROUTE TRIBAL AREA, PORT EDWARD / IZINGOLWENI TAR ROAD, TURN RIGHT PENDUKA TOWARDS GCILIMA AND TOWARDS MARGATE TAXI RANK PROCEED WITH GRAVEL ROAD -PENDUKA MANZAMHLOPHE GRAVEL ROAD PROCEED PASS JABULANI STORE D1095 GRAVEL XOLO SERVICE GRAVEL ROAD PROCEED ALONG TOWARDS GDILIMA, KWAMKHIZA STORE - DROP OFF AND PICK UP TURN LEFT TO D1092 NKONENI, TURN AROUND AT NKONENI / TUTUKA TAXI RANK, TURN RIGHT - OKHUSHWINI GRAVEL ROAD - THOKOTHE ROAD - SERVICE ROAD. DELIHLAZO TAXI RANK, TURN AROUND SAME ROUTE BACK.							
12.2	FROM GCILIMA D203- BHOKODI TURN LEFT R61 INTO EMOYENI	SA, STOP AT MHLABULUNGILE SCHOO TOWARDS MARGATE, TURN LEFT AT TAXI RANK, RETURN SAME BACK TO O	ikampini-mbambi high s DL, thandokuhle stori Ramsgate turn off, t Scilima.	E/SHA	OL PICK UP DROP OFF MQADI STOPPING ZONE, TURN RIGH AKA STORE DROP OFF AND PICK UP, PROCEED ALONG D203 RIGHT AT ALFORD AVENUE, TURN LEFT IN MARINE DRIVE, T	3,		
12.3	2206E02206EZ00194265 - 8.GCILIMA ROUTE TO MARGATE. FROM GCILIMA TAXI RANK, GCILIMA ROAD, MARGATE SERVICE TURN LEFT NKAMPINI MBAMBI HIGH SCHOOL PICK UP AND DROP OFF, MQADI STOPPING ZONE TURN RIGHT D203 BHOKODISA, STOP AT MHLABULUNGILE SCHOOL, THANDOKUHLE / SHAKA STORE DROP OFF AND PICK UP, PROCEED ALONG D203, TURN LEFT AT R61 TOWARDS MARGATE, TURN LEFT AT RAMSGATE TURN OFF, TURN LEFT IN MARINE DRIVE, TURN RIGHT INTO EMOYENI TAXI RANK. AND RETURN OPPOSITE ROUTE BACK.							
12.4	2206EV2206EZ0	0055166 - GCILIMA TO MARGATE						
	GCILIMA TAXI RANK, GCILIMA ROAD, MARGATE, SERVICE - TURN LEFT NKAMPINI - MBAMBI HIGH SCHOOL PICK UP AND DROP OFF, MOADI STOPPING ZONE, TURN RIGHT D203 - BHODISA, STOP AT MHLABULUNGILE SCHOOL, THANDOKUHLE / SHAKA STORE DROP OFF AND PICK UP PROCEED ALONG D203, TURN LEFT R61 TOWARDS MARGATE, TURN LEFT AT RAMSGATE TURN OFF, TURN RIGHT AT ALFORD AVENUE, TURN LEFT IN MARINE DRIVE, TURN RIGHT INTO EMOYENI TAXI RANK, RETURN OPPOSITE ROUTE BACK.							
12.5	2206EV2206EZ00194264 - MVUTSHINI TO MARGATE. FROM MVUTSHINI STAR POINTS TAXI RANK, PROCEED WITH GRAVEL ROAD TO MANKUNTSHANE PICK UP AT MBHELE BUS STOP, TURN RIGHT TO D1091 AT BANGUNI STORE PICK UP BANGUNI STORE, PROCEED THEN TURN LEFT INTO GRAVEL ROAD OATLANDS TOWARDS GAMALAKHE, TURN RIGHT INTO FASCADALE ROAD TO RAMSGATE PICK UP AND DROP OFF RAMSGATE TURN LEFT WITH R620 TO MARGATE-PROCEED WITH MARINE							
	DRIVE TURN RI	GHT TO MARGATE TAXI RANK, SAME	ROUTE BACK TO MVUTSH					
12.6	2206EZ2100CY00055167 - GCILIMA TO MARGATE TAXI RANK FROM MARGATE TAXI RANK TURN LEFT IN R61 MARINE DRIVE PROCEED ON THE R61 TOWARDS RAMSGATE, USE OLD RAMSGATE ROAD - ROAD AT SOUTHBROOM, TURN RIGHT INTO BUSHY VALE NO.1 PROCEED ON GRAVEL ROAD COME OUT AT BUSHY VALE NO.3 D337 - MARINA BEACH, PICK UP AT GCILIMA PHATHWA HIGH SCHOOL, TURN ON THE R102MARINA BEACH, PICK AND DROP OFF ZONE AT SOUTHBROOM, TURN LEFT ON THE R102 TO RAMSGATE, TAKE RAMSGATE TURN OFF ON TOLL ROAD, TURN RIGHT AT ALFORD AVENUE, TURN LEFT IN R61 MARINE DRIVE TURN RIGHT INTO EMOYENI TAXI RANK.							
12.7	2206EZ22067A00	0055168 - MVUSHINI TO MARGATE						
	GRAVEL ROAD - INTO GRAVEL R STOP AT MBHEL	OATSLANDS - TOWARDS GAMALAKH OAD, PICK UP AND DROP OFF AT THE	E, TURN RIGHT INTO D109 STAR POINTS RANK, MVI	97,TU JTSHI	INE DRIVE ,TURN RIGHT INTO FASCADALE ROAD TURN RIGH IRN LEFT INTO D1091 AT BUNGANI STORE PROCEED STRAIG IINI STOP - OFF AND PICK UP, WILTON ROAD - PROCEED LEF JANE ROAD GRAVEL ,TURN AROUND AT MANKUTSHANE RAM	GHT FT		
12.8	2206FG21008S1	0055171 - PORT EDWARD TO PORT SH	IEPSTONE					
	DRIVE - GOLDEN SEA PROCEED I WITH MARINE D MCDONALDS FA INTERSECTION,	N MOON, DROP OFF IN MARINE DRIVE MARINE DRIVE R61 TOWARDS SHELLY RIVE, STOP AND PICK UP IN MARINE I RM, STOP AND DROP OFF AT PORT S TURN LEFT IN BAZELY ROAD, TURN I	- UVONGO BUS STOP UV Y BEACH, STOP AT ABRIE DRIVE (OLD DRIVE-IN), PR HEPSTONE TECHNIKON F .EFT IN CONNER STREET,	ONGC SPIES OCEE PROC TURI	IVE TOWARDS SHELLEY BEACH, MANABA PICK UP ON MARII O - MARINE DRIVE PICK UP AND DROP OFF AT ST. MICHAEL SMARINE DRIVE AT PICK UP AND DROP OFF ZONE PROCEE ED WITH MARINE DRIVE-PICK UP AND DROP OFF AT OLD SEED WITH THE R61 - TURN RIGHT AT QUARRY ROAD IN RIGHT IN MCARTHUR STREET, TURN RIGHT IN DENNIS O PORT SHEPSTONE TAXI RANK SAME ROUTE BACK.	ON-		
12.9	2206FG22067A0	0194261 - PORT EDWARD TO PORT SH	IEPSTONE					
	FROM PORT EDWARD TAXI RANK TURN RIGHT TO THE ROBOT, AT THE ROBOT TURN LEFT TO R61 AND PROCEED WITH R61 TOWARDS MUNSTER PICK UP AND DROP OFF AT MUNSTER, PROCEED TO TRAFALGAR PICK UP AND DROP OFF AND PROCEED TOWARDS SAN LAMEER PICK UP AND DROP OFF MARINA BEACH PROCEED TOWARDS SOUTHBROOM BUS STOP PICK UP AND DROP. PROCEED STRAIGHT WITH R61, TURN LEFT TO ALFORD ROAD AND TURN RIGHT WITH ALFORD TO R620, PROCEED WITH R620 MARINE DRIVE TO MANABA PICK UP AND DROP OFF AT MANABA BUS STOP, PROCEED WITH MARINE DRIVE UVONGO PICK UP AND DROP OFF UVONGO BUS STOP, PROCEED ST MICHAELS PICK UP AND DROP OFF AT ST MICHAELS, PROCEED TO SHELLY BEACH STOP AT ABRI SPIES PICK UP AND DROP OFF, PROCEED WITH MARINE DRIVE TOWARDS MC DONALDS FARM STOP AND DROP OFF PORT SHEPSTONE TECHNIKON PROCEED WITH R61TURN RIGHT AT QUARRY ROAD INTERSECTION TURN LEFT IN BAZLEY ROAD TURN LEFT INTO CORNNER ROAD TURN RIGHT IN MC ARTHUR STREET TURN RIGHT IN DENNIS SHEPSTONE TURN LEFT IN RYDER STREET ACROSS NELSON MANDELA INTO PORT SHEPSTONE TAXI RANK SAME ROUTE BACK TO PORT EDWARD.(CHANGE OF STARTING POINT) AS PER THE DECISION OF THE BOARD.					D A BUS OFF N IN		

2		transport	GAZETTE				
Sh		Department: Transport	LGKZNG46-2023-FEB				
~	Source State	Province of KwaZulu-Natal	REGION: ALL				
2.10	2206FG2206EZ0	0055162 - MARGATE TO PORT EDWARD					
	FROM MARGAT	E TAXI RANK TURN LEFT TO MARINE DRIVE,PICK UP AT VILI	LA DEL SOL, TURN RIGHT ALFORD AVENUE 61 - TURN LEFT R61 TOLL				
	EDWARD, PICK U THE R620 TOWA	JP AND DROPOFF AT SAN LAMEER, PROCEED ON THE R620	IP OFF SOUTHBROOM,PROCEED ALONG R620 TOWARDS PORT TOWARDS TRAFALGAR,PICK AND DROP OFF AT TRAFALGAR PROCEED ON OCEED ON THE R620 PICK UP AND DROP OFF AT IZINGOLWENI TURN ARGATE.				
2.11	2206FG2206FK0	0055163 - 2. PORT EDWARD /IZINGOLWENI/BRAEMER/MARC	GATE ROUTE.				
	IZINGOLWENI, T ROAD- ENKOME PROCEED TO B	URN RIGHT - GRAVEL ROAD BRAEMAR/ NZIMANDE ROAD, I NI TOWARDS NZIMANDE, PROCEED ALONG PASS ENTABEI	RAEMAR ROAD, PROCEED ALONG BRAEMAR ROAD TOWARDS ENKONENI STORE-DROP OFF AND PICK UP, PROCEED ALONG GRAVEL NI SCHOOL, PROCEED SOMBISI STORE, TURN LEFT D861 TO WOZA IARD PROCEED PAST TONGASI SCHOOL, TONGASI TAXI RANK,BALUNA ICK.				
2.12	2206FG2206F000055164 - PORT EDWARD TO WOZA FROM PORT EDWARD TAXI RANK TURN RIGHT INTO MAIN ROAD ROBOTS PROCEED R61 TOLL TOWARDS MARGATE, PROCEED R61 PAST PALM BEACH, TURN LEFT TOWARDS IZINGOLWENI, NZIMAKWE ROAD - TAR ROAD PROCEED TO THE OLD MUNSTER ROAD – MUNSTER SHOPPING CENTRE, TURN RIGHT INTO IZINGOLWENI GRAVEL ROAD PASS JERICO STORE, PICK UP AND DROP OFF AT GATE STORE, TONGASI ROAD D1097,TURN RIGHT D0861 - WOZA ROAD PROCEED STRAIGHT ALONG WOZA ROAD. TURN LEFT TO PORT EDWARD TAXI RANK.						
2.13		0055170 - 8. LAMONT ROUTE - MARGATE.					
	PICK AND DROP STOP - STOP OF	OFF,MTHOMBOTHI SCHOOL STOPPING ZONE PROCEED A FF AND PICK UP - DIP TANK, TURN OFF TO SERVICE ROAD I	NDE HIGH SCHOOL PROCEED ALONG D1091 GRAVEL ROAD, DLAMINI STOP LONG TO LUDIMOLA CLINIC – PICK AND DROP OFF ZONE, LAMONG BIG NOMWEMABALA, TURN RIGHT TOWARDS SUNDUZA ROAD PROCEED TAXI RANK USE THE SAME ROUTE BACK TO MARGATE TAXI RANK AND				
2.14	-	00194259 - PORT EDWARD TO WOZA / NZIMAKWE ROUTE.					
	TURN LEFT TOV	VARDS IZINGOLWENI. NZIMAKWE ROADTARR ROAD, PRO	ROCEED R61 TOLL TOWARDS MARGATE , PROCEED R61 PALM BEACH, DCEED TO MUNSTER ROAD 7MUNSTER SHOPPING CENTRE, TURN RIGHT IOP OFF AT GATE STORE, THONGASI ROAD D1097, TURN RIGHT D0861- 'ORT EDWARD TAXI RANK.				
2.15	2206FG220BGG	00194260 - PORT EDWARD - XOLO/ GCILIMA ROUTE					
	ROAD, TURN RI ROAD, PROCEE DROP OFF AND	GHT PENDUKA TOWARDS GCILIMA AND MARGATE TAXI RA D PASS JABULANI STORE D1095 GRAVEL XOLO SERVICE G	TOWARDS XOLO ROUTE TRIBAL AREA, PORT EDWARD/ IZINGOLWENI TARR NK, PROCEED WITH GRAVEL ROAD PENDUKA MANZAMHLOPHE GRAVEL RAVEL ROAD, PROCEED ALONG TOWARDS GCILIMA, KWA MKHIZE STORE ' ND AT NKOTHANENI/THUTHUKA TAXI RANK, TURN RIGHT OKHUSHWINI AROUND SAME BACK.				
2.16	220BGG2206EZ0	0194262 - PORT EDWARD TO MARGATE.					
	PICK UP AND DE DROP OFF MAR	ROP OFF AT MUNSTER, PROCEED TO TRAFALGAR PICK UP INA BEACH PROCEED TOWARDS SOUTHBROOM BUS STOP	BOT TURN LEFT TO R61 AND PROCEED WITH R61 TOWARDS MUNSTER AND DROP OFF AND PROCEED TOWARDS SAN LAMEER PICK UP AND P PICK UP AND DROP OFF, PROCEED STRAIGHT WITH R61, TURN LEFT TO R620 TO EMOYENI TAXI RANK, SAME ROUTE BACK TO THE RANK.				
2.17	220BGG2206FG	00194258 - PORT EDWARD / BRAEMAR/IZINGOLWENI/ MARG	ATE ROUTE				
	IZINGOLWENI, T ROAD – ENKON PROCEED TO B	URN RIGHT- GRAVEL ROAD BREAMER /NZIMAKWE ROAD, E ENI TOWARDS NZIMAKWE, PROCEED ALONG, PASS ENTAE	LEFT INTO BREAMER ROAD. PROCEED ALONG BREAMER ROAD TOWARDS ENKONENI STORE- DROP OFF AND PICK UP, PROCEED ALONG GRAVEL BENI SCHOOL, PROCEED SOMPISI STORE, TURN LEFT D861 TO WOZA, DWARD, PROCEED PASS THONGASI SCHOOL, THONGASI TAXI RANK, ROUTINE BACK.				
2.18	220BGY2206EZ0	0194266LAMONT ROUTE- MARGATE .					
	STOP PICK UP A LAMONT BIG ST	ND DROP OFF, MTHOMBOTHI SCHOOL STOPPING ZONE, P	ILONDE HIGH SCHOOL, PROCEED ALONG D1091 GRAVEL ROAD, DLAMINI ROCEED ALONG TO LUDIMALA CLINIC PICK UP AND DROP OFF ZONE, ERVICE ROAD NGWEMABALA, TURN TOWARDS SUNDUZA TAXI RANK. USE				
2.19	9 KZPRERC2807320 - PORT EDWARD TO WOZA (ALTERNATIVE ROUTE) FROM WOZA NKONENI SPORTS FIELD PROCEED TO WOZA PICK AND DROP OFF KWANDELU, PROCEED TO MSINSINI PICK AND DROP OFF, PROC ALONG D0861 TURN LEFT P69 DROP OFF KWAMHAMBULA, TURN RIGHT D1097, PROCEED ALONG PICK AND DROP AT THONGATHI BUS STOP, TUR RIGHT INTO R61, PROCEED TO LEISURE BAY PICK AND DROP, THEN PROCEED TO PORT EDWARD AT THE ROBOT TURN RIGHT TO IZINGOLWENI TURN LEFT TO PORT EDWARD TAXI RANK AND RETURN BACK USING THE SAME ROUTE.						
2.20	KZPRERC2807369 - PHENDUKA TO MARGATE FROM PHENDUKA PICK AND DROP ESIDODANENI, PROCEED ALONG WITH P732 PICK AND DROP AT MANZAMHLOPHE MPCC, PROCEED PICK AND DROP AT THOKOTHE, PROCEED PASS OKHUSHWINI, PROCEED PICK AND DROP THOLOTHE, PROCEED PICK AND DROP OF JABULA INN, PROCEED PICK AND DROP TO SOUTHBROOM, TURN LEFT WITH R620 PICK UP AND DROP OFF AT PISTOL SALOON, PROCEED TO RAMSGATE BUS STOP PICK AND DROP, TURN RIGHT TO EMOYENI CENTRE TAXI RANK AND RETURN BACK USING THE SAME ROUTE.						
2.21	KZPRERC2807418 - BRAEMAR TO MARGATE FROM BRAEMAR STORE TURN RIGHT TO IZINGOLWENI ROAD, TURN LEFT INTO P69 PICK UP AND DROP OFF AT GATE STORE, PROCEED TO MUNSTER ROAD, T JUNCTION TURN LEFT OR RIGHT TO MUNSTER PICK AND DROP AT MUNSTER SHOPPING CENTER, THEN TURN LEFT INTO R61 BOTH JOIN R61, PROCEED PICK AND DROP PASS TRAFALGAR, SAN-LAMEER, PROCEED PICK AND DROP MARINA BEACH, SOUTHBROOM, PROCEED WITH R61 PICK AND DROP, RAMSGATE NORTH OFF RAMP PASS ALFORD ROAD, TURN LEFT INTO R620 PICK AND DROP AT RAMSGATE NORTH BUS STOP, PROCEED AND TURN RIGHT EMOYENI CENTRE TAXI RANK AND RETURN BACK USING THE SAME ROUTE.						
2.22	KZPRERC2807467 - NKONENI TO MARGATE FROM NKONENI OPPOSITE NKONENI SPORT FIELD PROCEED WITH D0861 PICK AND DROP KWANDELU, PROCEED MSINSINI TURN LEFT INTO P69 DROP OFF BHAMBULA TAXI RANK, PROCEED PICK AND DROP AT GATE STORE, PROCEED TO MUNSTER SHOPPING CENTRE, TURN LEFT PROCEED PICK AND DROP TRAFALGAR, PROCEED PICK AND DROP SAN-LAMEER, PROCEED PICK AND DROP MARINA BEACH, PROCEED PICK AND DROP OFF SOUTH BROOM, TURN LEFT R620 PICK AND DROP PISTOL SALOON, THEN PROCEED PICK AND DROP AT RAMSGATE BUS STOP, THEN PROCEED AND TURN RIGHT INTO EMOYENI CENTRE (MARGATE TAXI RANK AND RETURN BACK USING THE SAME ROUTE.						
2.23	FROM KWALATS	, PROCEED PASS SOUTHBROOM, TURN LEFT INTO R620 PI	CK AND DROP MUNSTER, TRAFALGAR, SAN-LAMEER, PICK AND DROP CK AND DROP PASS PISTOL SALOON, PROCEED PICK AND DROP PASS SITRE TAXI RANK AND RETURN BACK USING THE SAME ROUTE.				





REGION: ALL

12.24 KZPRERC2807565 - KWALATSHODA TO PORT EDWARD FROM KWALATSHODA PROCEED TO KWALATSHODA PROCEED TO KWALATSHODA ROAD, TURN RIGHT R61, PROCEED PICK AND DROP PASS MATIRSON SQUARE, PICK AND DROP ESTUARY HOTEL, PROCEED AND TURN RIGHT AT THE ROBOT TO IZINGOLWENI ROAD, PROCEED AND TURN LEFT INTO PORT EDWARD TAXI RANK AND RETURN BACK USING THE SAME ROUTE.

K		transport					
2		transport Department:					
		Transport			LGKZNG46-2023-FEB		
	Statute State	Province of KwaZulu-Natal			REGION: ALL		
1)	Application Nur	nber: APP0150567	2)	Gazette Number	: LGKZNG46-2023-FEB		
3)	Applicant: TS N ID NO. 79072852		4)	Applicant Addre P.O BOX 1850	ss:		
		MBANANI TAXI ASSOCIATION(KZN)		MARGATE 4275			
5)	Existing Licenc ID NO. NOT APP	e Holder: NOT APPLICABLE PLICABLE	6)		e Holder Address: E		
7)	Type of applica	tion: NEW OPERATING LICENCE	8)	Operating Licen	ce Number: NOTAVAILABLE		
9)	Vehicle Type: N	IINIBUS	10)	1 X 15 (SEATED)	+ 0 (STANDING)		
11)	Region: UGU-O	GWINI					
12.1	PORT EDWARD GCILIMA AND TO STORE D1095 G LEFT TO D1092	RAVEL XOLO SERVICE GRAVEL ROAD PROCE	AREA, PORT EDWARI IH GRAVEL ROAD -PE EED ALONG TOWARD JKA TAXI RANK, TURN	NDUKA MANZAMHLO S GDILIMA, KWAMKHI	PHE GRAVEL ROAD PROCEED PASS JABULANI		
12.2	2206EO2206EZ0	0194263 - GCILIMA TO MARGATE GCILIMA TA	XI RANK.				
	D203- BHOKODI TURN LEFT R61	R-D MARGATE, SERVICE TURN LEFT NKAMPIN SA, STOP AT MHLABULUNGILE SCHOOL, THAI TOWARDS MARGATE, TURN LEFT AT RAMSG TAXI RANK, RETURN SAME BACK TO GCILIMA	NDOKUHLE STORE/SI ATE TURN OFF, TUR	HAKA STORE DROP O	FF AND PICK UP, PROCEED ALONG D203,		
12.3	2206EO2206EZ0	0194265 - 8.GCILIMA ROUTE TO MARGATE.					
	FROM GCILIMA TAXI RANK, GCILIMA ROAD, MARGATE SERVICE TURN LEFT NKAMPINI MBAMBI HIGH SCHOOL PICK UP AND DROP OFF, MQADI STOPPING ZONE TURN RIGHT D203 BHOKODISA, STOP AT MHLABULUNGILE SCHOOL, THANDOKUHLE / SHAKA STORE DROP OFF AND PICK UP, PROCEED ALONG D203, TURN LEFT AT R61 TOWARDS MARGATE, TURN LEFT AT RAMSGATE TURN OFF, TURN LEFT IN MARINE DRIVE, TURN RIGHT INTO EMOYENI TAXI RANK, AND RETURN OPPOSITE ROUTE BACK.						
12.4	2206EV2206EZ0	0055166 - GCILIMA TO MARGATE					
	GCILIMA TAXI RANK, GCILIMA ROAD, MARGATE, SERVICE - TURN LEFT NKAMPINI - MBAMBI HIGH SCHOOL PICK UP AND DROP OFF, MQADI STOPPING ZONE, TURN RIGHT D203 - BHODISA, STOP AT MHLABULUNGILE SCHOOL, THANDOKUHLE / SHAKA STORE DROP OFF AND PICK UP PROCEED ALONG D203, TURN LEFT R61 TOWARDS MARGATE, TURN LEFT AT RAMSGATE TURN OFF, TURN RIGHT AT ALFORD AVENUE, TURN LEFT IN MARINE DRIVE, TURN RIGHT INTO EMOVENI TAXI RANK, RETURN OPPOSITE ROLUTE BACK.						
12.5	2206EV2206EZ0	0194264 - MVUTSHINI TO MARGATE.					
	FROM MVUTSHINI STAR POINTS TAXI RANK, PROCEED WITH GRAVEL ROAD TO MANKUNTSHANE PICK UP AT MBHELE BUS STOP, TURN RIGHT TO D1091 AT BANGUNI STORE PICK UP BANGUNI STORE, PROCEED THEN TURN LEFT INTO GRAVEL ROAD OATLANDS TOWARDS GAMALAKHE, TURN RIGHT INTO FASCADALE ROAD TO RAMSGATE PICK UP AND DROP OFF RAMSGATE TURN LEFT WITH R620 TO MARGATE-PROCEED WITH MARINE DRIVE TURN RIGHT TO MARGATE TAXI RANK, SAME ROUTE BACK TO MVUTSHINI.						
12.6	2206EZ2100CY00055167 - GCILIMA TO MARGATE TAXI RANK FROM MARGATE TAXI RANK TURN LEFT IN R61 MARINE DRIVE PROCEED ON THE R61 TOWARDS RAMSGATE, USE OLD RAMSGATE ROAD - ROAD AT SOUTHBROOM, TURN RIGHT INTO BUSHY VALE NO.1 PROCEED ON GRAVEL ROAD COME OUT AT BUSHY VALE NO.3 D337 - MARINA BEACH, PICK UP AT GCILIMA PHATHWA HIGH SCHOOL, TURN ON THE R102MARINA BEACH, PICK AND DROP OFF ZONE AT SOUTHBROOM, TURN LEFT ON THE R102 TO RAMSGATE, TAKE RAMSGATE TURN OFF ON TOLL ROAD, TURN RIGHT AT ALFORD AVENUE, TURN LEFT IN R61 MARINE DRIVE TURN RIGHT INTO EMOYENI TAXI RANK.						
12.7	2206EZ22067A0	0055168 - MVUSHINI TO MARGATE					
	MVUSHINI ROUTE TURN LEFT INTO MARINE DRIVE, PROCEED STRAIGHT INTO MARINE DRIVE, TURN RIGHT INTO FASCADALE ROAD TURN RIGHT INTO GRAVEL ROAD - OATSLANDS - TOWARDS GAMALAKHE, TURN RIGHT INTO D1097,TURN LEFT INTO D1091 AT BUNGANI STORE PROCEED STRAIGHT INTO GRAVEL ROAD, PICK UP AND DROP OFF AT THE STAR POINTS RANK, MVUTSHINI STOP - OFF AND PICK UP, WILTON ROAD - PROCEED LEFT STOP AT MBHELE STOP - PICK UP AND DROP OFF POINTS, TURN RIGHT MANKUTSHANE ROAD GRAVEL, TURN AROUND AT MANKUTSHANE RANK SAME ROUTE BACK TO MARGATE.						
12.8	2206FG21008S1	0055171 - PORT EDWARD TO PORT SHEPSTO	NE				
	FROM TAXI RANK TURN RIGHT IN MARINE DRIVE - R61, PROCEED WITH MARINE DRIVE TOWARDS SHELLEY BEACH, MANABA PICK UP ON MARINE DRIVE - GOLDEN MOON, DROP OFF IN MARINE DRIVE - UVONGO BUS STOP UVONGO - MARINE DRIVE PICK UP AND DROP OFF AT ST. MICHAEL-ON- SEA PROCEED MARINE DRIVE R61 TOWARDS SHELLY BEACH, STOP AT ABRIE SPIES MARINE DRIVE AT PICK UP AND DROP OFF AT OLD WITH MARINE DRIVE, STOP AND PICK UP IN MARINE DRIVE (OLD DRIVE-IN), PROCEED WITH MARINE DRIVE-PICK UP AND DROP OFF AT OLD MCDONALDS FARM, STOP AND DROP OFF AT PORT SHEPSTONE TECHNIKON PROCEED WITH THE R61 - TURN RIGHT AT QUARRY ROAD INTERSECTION, TURN LEFT IN BAZELY ROAD, TURN LEFT IN CONNER STREET, TURN RIGHT IN MCARTHUR STREET, TURN RIGHT IN DENNIS SHEPSTONE, TURN LEFT IN RYDER STREET ACROSS NELSON MANDELA DRIVE INTO PORT SHEPSTONE TAXI RANK SAME ROUTE BACK.						
12.9	2206FG22067A0	0194261 - PORT EDWARD TO PORT SHEPSTO	NE				
	FROM PORT EDWARD TAXI RANK TURN RIGHT TO THE ROBOT, AT THE ROBOT TURN LEFT TO R61 AND PROCEED WITH R61 TOWARDS MUNSTER PICK UP AND DROP OFF AT MUNSTER, PROCEED TO TRAFALGAR PICK UP AND DROP OFF AND PROCEED TOWARDS SAN LAMEER PICK UP AND DROP OFF MARINA BEACH PROCEED TOWARDS SOUTHBROOM BUS STOP PICK UP AND DROP. PROCEED STRAIGHT WITH R61, TURN LEFT TO ALFORD ROAD AND TURN RIGHT WITH ALFORD TO R620, PROCEED WITH R620 MARINE DRIVE TO MANABA PICK UP AND DROP OFF AT MANABA BUS STOP, PROCEED WITH MARINE DRIVE UVONGO PICK UP AND DROP OFF, VONGO BUS STOP, PROCEED TO ST MICHAELS PICK UP AND DROP OFF AT ST MICHAELS, PROCEED TO SHELLY BEACH STOP AT ABRI SPIES PICK UP AND DROP OFF, PROCEED WITH MARINE DRIVE TOWARDS MC DONALDS FARM STOP AND DROP OFF PORT SHEPSTONE TECHNIKON PROCEED WITH R61TURN RIGHT AT QUARRY ROAD INTERSECTION TURN LEFT IN BAZLEY ROAD TURN LEFT INTO CORNNER ROAD TURN RIGHT IN MC ARTHUR STREET TURN RIGHT IN DENNIS SHEPSTONE TURN LEFT IN RYDER STREET ACROSS NELSON MANDELA INTO PORT SHEPSTONE TAXI RANK SAME ROUTE BACK TO PORT EDWARD.(CHANGE OF STARTING POINT) AS PER THE DECISION OF THE BOARD.						

transport GAZETTE Department: LGKZNG46-2023-FEB Transport **REGION: ALL** Province of KwaZulu-Natal 2206FG2206EZ00055162 - MARGATE TO PORT EDWARD 12.10 FROM MARGATE TAXI RANK TURN LEFT TO MARINE DRIVE, PICK UP AT VILLA DEL SOL, TURN RIGHT ALFORD AVENUE 61 - TURN LEFT R61 TOLL ROAD, PROCEED WITH TOLL THROUGH SOUTHBHROOM, PICK UP AND DROP OFF SOUTHBROOM, PROCEED ALONG R620 TOWARDS PORT EDWARD, PICK UP AND DROPOFF AT SAN LAMBER, PROCEED ON THE R620 TOWARDS TRAFALGAR, PICK AND DROP OFF AT TRAFALGAR PROCEED ON THE R620 TOWARDS MUNSTER, PICK UP AND DROP OFF AT MUNSTER, PROCEED ON THE R620 PICK UP AND DROP OFF AT IZINGOLWENI TURN OFF, PROCEED R620 TOWARDS PORT EDWARDS SAME ROUTE BACK TO MARGATE 12.11 2206FG2206FK00055163 - 2. PORT EDWARD /IZINGOLWENI/BRAEMER/MARGATE ROUTE FROM BRAEMAR ROAD, IZINGOLWENI, PORT EDWARD, TURN LEFT INTO BRAEMAR ROAD, PROCEED ALONG BRAEMAR ROAD TOWARDS IZINGOLWENI, TURN RIGHT - GRAVEL ROAD BRAEMAR/ NZIMANDE ROAD, ENKONENI STORE-DROP OFF AND PICK UP, PROCEED ALONG GRAVEL ROAD- ENKOMENI TOWARDS NZIMANDE, PROCEED ALONG PASS ENTABENI SCHOOL, PROCEED SOMBISI STORE, TURN LEFT D861 TO WOZA PROCEED TO BAMBULA TAXI RANK TONGAAT ROAD TOWARDS PORT EDWARD PROCEED PAST TONGASI SCHOOL, TONGASI TAXI RANK,BALUNA ROAD TURN RIGHT TOWARDS PORT EDWARD TAXI RANK SAME ROUTE BACK 12.12 2206FG2206FQ00055164 - PORT EDWARD TO WOZA 2206F020065104 - PORT EDWARD TO WOZA FROM PORT EDWARD TAXI RANK TURN RIGHT INTO MAIN ROAD ROBOTS PROCEED R61 TOLL TOWARDS MARGATE, PROCEED R61 PAST PALM BEACH, TURN LEFT TOWARDS IZINGOLWENI, NZIMAKWE ROAD - TAR ROAD PROCEED TO THE OLD MUNSTER ROAD – MUNSTER SHOPPING CENTRE, TURN RIGHT INTO IZINGOLWENI GRAVEL ROAD PASS JERICO STORE, PICK UP AND DROP OFF AT GATE STORE, TONGASI ROAD D1097,TURN RIGHT D0861 - WOZA ROAD PROCEED STRAIGHT ALONG WOZA ROAD, TURN LEFT TO PORT EDWARD TAXI RANK. 12.13 2206FG2206LS10055170 - 8. LAMONT ROUTE - MARGATE. FROM MANKUTSHANE RANK, TURN RIGHT GRAVEL ROAD D1091, STOP MONDE HIGH SCHOOL PROCEED ALONG D1091 GRAVEL ROAD, DLAMINI STOP PICK AND DROP OFF.MTHOMBOTHI SCHOOL STOPPING ZONE PROCEED ALONG TO LUDIMOLA CLINIC – PICK AND DROP OFF ZONE, LAMONG BIG STOP - STOP OFF AND PICK UP - DIP TANK, TURN OFF TO SERVICE ROAD NOMWEMBALA, TURN RIGHT TOWARDS SUNDUZA ROAD PROCEED STRAIGHT WITH DINGSTONE GRAVEL ROAD, TURN AROUND AT SUNDUZA TAXI RANK USE THE SAME ROUTE BACK TO MARGATE TAXI RANK AND RETURN 12.14 2206FG220BGG00194259 - PORT EDWARD TO WOZA / NZIMAKWE ROUTE. FROM PORT EDWARD TAXI RANK TURN RIGHT INTO MAIN ROAD ROBOT, PROCEED R61 TOLL TOWARDS MARGATE , PROCEED R61 PALM BEACH. TURN LEFT TOWARDS IZINGOLWENI. NZIMAKWE ROAD --- TARR ROAD, PROCEED TO MUNSTER ROAD /MUNSTER SHOPPING CENTRE, TURN RIGHT INTO IZINGOLWENI GRAVEL ROAD PASS JERICHO STORE PICK UP AND DROP OFF AT GATE STORE, THONGASI ROAD D1097, TURN RIGHT D0861-WOZA ROAD, PROCEED STRAIGHT ALONG WOZA ROADD, TURN LEFT TO PORT EDWARD TAXI RANK. 12.15 2206FG220BGG00194260 - PORT EDWARD - XOLO/ GCILIMA ROUTE FROM PORT EDWARD / XOLO/ GCILIMA ROUTEPORT EDWARD TAXI RANK TOWARDS XOLO ROUTE TRIBAL AREA, PORT EDWARD/ IZINGOLWENI TARR ROAD, TURN RIGHT PENDUKA TOWARDS GCILIMA AND MARGATE TAXI RANK, PROCEED WITH GRAVEL ROAD --- PENDUKA MANZAMHLOPHE GRAVEL ROAD, PROCEED PASS JABULANI STORE DI995 GRAVEL XOLO SERVICE GRAVEL ROAD, PROCEED ALONG TOWARDS GCILIMA, KWA MKHIZE STORE ? DROP OFF AND PICK UP, TURN LEFT TO D1092 NKOTHANENI, TURN AROUND AT NKOTHANENI/THUTHUKA TAXI RANK, TURN RIGHT OKHUSHWINI GRAVEL ROAD, THOKOTHE ROAD SERVICE DELIHLAZO TAXI RANK, TURN AROUND SAME BACK. 12.16 220BGG2206EZ00194262 - PORT EDWARD TO MARGATE FROM PORT EDWARD TAXI RANK TURN RIGHT TO THE ROBOT, AT THE ROBOT TURN LEFT TO R61 AND PROCEED WITH R61 TOWARDS MUNSTER PICK UP AND DROP OFF AT MUNSTER, PROCEED TO TRAFALGAR PICK UP AND DROP OFF AND PROCEED TOWARDS SAN LAMEER PICK UP AND DROP OFF MARINA BEACH PROCEED TOWARDS. SOUTHBROOM BUS STOP PICK UP AND DROP OFF, PROCEED STRAIGHT WITH R61, TURN LEFT TO ALFORD ROAD AND TURN RIGHT WITH ALFORD TO R620, PROCEED WITH R620 TO EMOYENI TAXI RANK, SAME ROUTE BACK TO THE RANK. 12.17 220BGG2206EG00194258 - PORT EDWARD / BRAEMAR/IZINGOI WENI/ MARGATE ROUTE STARTING POINT – BREAMER ROAD, IZINGOLWENI, PORT EDWARD TURN LEFT INTO BREAMER ROAD. PROCEED ALONG BREAMER ROAD TOWARDS IZINGOLWENI, TURN RIGHT- GRAVEL ROAD BREAMER /NZIMAKWE ROAD, ENKONENI STORE- DROP OFF AND PICK UP, PROCEED ALONG GRAVEL ROAD – ENKONENI TOWARDS NZIMAKWE, PROCEED ALONG, PASS ENTABENI SCHOOL, PROCEED SOMPISI STORE, TURN LEFT D861 TO WOZA, PROCEED TO BHAMBULA TAXI RANK, THONGASI ROAD TOWARDS PORT EDWARD, PROCEED PASS THONGASI SCHOOL, THONGASI TAXI RANK, BALULA ROAD, TURN RIGHT TOWARDS PORT EDWARD TAXI RANK, SAME ROUTINE BACK. 12.18 220BGY2206E700194266 - LAMONT ROUTE- MARGATE FROM MANKUNTSHANE RANK, TURN RIGHT GRAVEL ROAD D1091, STOP MLONDE HIGH SCHOOL, PROCEED ALONG D1091 GRAVEL ROAD, DLAMINI STOP PICK UP AND DROP OFF, MTHOMBOTHI SCHOOL STOPPING ZONE, PROCEED ALONG TO LUDIMALA CLINIC --- PICK UP AND DROP OFF ZONE, LAMONT BIG STOP ? DROP OFF AND PICK UP ? DIP TANK, TURN OFF TO SERVICE ROAD NGWEMABALA, TURN TOWARDS SUNDUZA TAXI RANK. USE THE SAME ROUTE BACK TO MARGATE TAXI RANK AND RETURN. KZPRERC2807320 - PORT EDWARD TO WOZA (ALTERNATIVE ROUTE) FROM WOZA NKONENI SPORTS FIELD PROCEED TO WOZA PICK AND DROP OFF KWANDELU, PROCEED TO MSINSINI PICK AND DROP OFF, PROCEED ALONG D0861 TURN LEFT P69 DROP OFF KWAMHAMBULA, TURN RIGHT D1097, PROCEED ALONG PICK AND DROP AT THONGATHI BUS STOP, TURN RIGHT INTO R61, PROCEED TO LEISURE BAY PICK AND DROP, THEN PROCEED TO PORT EDWARD AT THE ROBOT TURN RIGHT TO IZINGOLWENI AND 12.19 TURN LEFT TO PORT EDWARD TAXI RANK AND RETURN BACK USING THE SAME ROUTE KZPRERC2807369 - PHENDUKA TO MARGATE FROM PHENDUKA PICK AND DROP ESIDODANENI, PROCEED ALONG WITH P732 PICK AND DROP AT MANZAMHLOPHE MPCC, PROCEED PICK AND DROP AT THOKOTHE, PROCEED PASS OKHUSHWINI, PROCEED PICK AND DROP THOLOTHE, PROCEED PICK AND DROP OFF JABULA INN, PROCEED PICK AND DROP TO SOUTHBROOM, TURN LEFT WITH R620 PICK UP AND DROP OFF AT PISTOL SALOON, PROCEED TO RAMSGATE BUS STOP PICK AND DROP, TURN RIGHT TO EMOYENI CENTRE TAXI RANK AND RETURN BACK USING THE SAME ROUTE. 12.20 12.21 KZPRERC2807418 - BRAEMAR TO MARGATE KZPRERC2807418 - BKAEMAAR TO MARGATE FROM BRAEMAR STORE TURN RIGHT TO IZINGOLWENI ROAD, TURN LEFT INTO P69 PICK UP AND DROP OFF AT GATE STORE, PROCEED TO MUNSTER ROAD, T JUNCTION TURN LEFT OR RIGHT TO MUNSTER PICK AND DROP AT MUNSTER SHOPPING CENTER, THEN TURN LEFT INTO R61 BOTH JOIN R61, PROCEED PICK AND DROP PASS TRAFALGAR, SAN-LAMEER, PROCEED PICK AND DROP MARINA BEACH, SOUTHBROOM, PROCEED WITH R61 PICK AND DROP, RAMSGATE NORTH OFF RAMP PASS ALFORD ROAD, TURN LEFT INTO R620 PICK AND DROP AT RAMSGATE NORTH BUS STOP, PROCEED AND TURN RIGHT EMOYENI CENTRE TAXI RANK AND RETURN BACK USING THE SAME ROUTE 12.22 KZPRERC2807467 - NKONENI TO MARGATE REPERCESURATION FUNCTION TO MARGATE FROM INCORNI OPPOSITE INCONENI SPORT FIELD PROCEED WITH D0861 PICK AND DROP KWANDELU, PROCEED MSINSINI TURN LEFT INTO P69 DROP OFF BHAMBULA TAXI RANK, PROCEED PICK AND DROP AT GATE STORE, PROCEED TO MUNSTER SHOPPING CENTRE, TURN LEFT INTO R61 PROCEED PICK AND DROP TRAFALGAR, PROCEED PICK AND DROP SAN-LAMEER, PROCEED PICK AND DROP MARINA BEACH, PROCEED PICK AND DROP OFF SOUTH BROOM, TURN LEFT R620 PICK AND DROP PISTOL SALOON, THEN PROCEED PICK AND DROP AT RAMSGATE BUS STOP, THEN PROCEED AND TURN RIGHT INTO EMOYENI CENTRE (MARGATE) TAXI RANK AND RETURN BACK USING THE SAME ROUTE 12.23 KZPRERC2807516 - KWALATSHODA TO MARGATE NET NEUCONTRACTOR NOT A CONTRACT OF A CONTRACT ON A CONTRACT OF A CONTRACT RAMSGATE BUS STOP PROCEED AND TURN RIGHT MARGATE/EMOYENI CENTRE TAXI RANK AND RETURN BACK USING THE SAME ROUTE



		transport		GAZETTE
		Department:		LGKZNG46-2023-FEB
4		Transport Province of KwaZulu-Natal		REGION: ALL
	ANTING STOR			
1)	••	nber: APP0150568	2)	Gazette Number: LGKZNG46-2023-FEB
3)	Applicant: FA S ID NO. 5512280		4)	Applicant Address: P O BOX 2011
	Association: PO	OMEROY TAXI ASSOCIATION		DUNDEE KWAZULU-NATAL
-	Eviating Licens		0	3000 Existing License Holder Address:
5)	ID NO. NOT APP	e Holder: NOT APPLICABLE PLICABLE	6)	Existing Licence Holder Address: NOT APPLICABLE
7)		tion: NEW OPERATING LICENCE	8)	Operating Licence Number: NOTAVAILABLE
9)	Vehicle Type: N		10)	1 X 15 (SEATED) + 0 (STANDING)
11) 12.1	Region: UMZIN	0053076 - APPROVED ROUTES POMEROY TAXI		
	ALTERNATIVE TO WILSON STF LANDMAN STRE HATTINGSPRUI FROM NEWCAS R103 TO VILLEF M2, FROM M2 O ANDERSON STF COMMISSIONEF	1 FROM: POMEROY TAXI RANK (SHEPSTONE S REET, DUNDEE, FROM WILSON ST TURN LEFT EET (R68), FROM KARL LANDMAN STREET FOL T FOLLOW R621 TO DANNHAUSER, FROM DAN TLE TURN LEFT ONTO R34 (MEMEL), FOLLOW S, FROM VILLERS TURN RIGHT ONTO N3, FOL FF- RAMP ONTO SIEMERT ROAD (M31), FROM REET, FROM ANDERSON STREET TO NUGGET & STREET TURN RIGHT INTO RISSIK STREET (M	TREET) TURN RIGHT II INTO VICTORIA STREE LOW R68, FROM R68 T NHAUSER FOLLOW R6 R34 TO MEMEL, FOLLO LOW N3 TO HEIDELBU SIMERT ROAD (M31) FI STREET, FROM NUGGI (9), FROM RISSIK STRI	NTO R33 POMEROY FOLLOW R33 TO HELPMEKAAR, FOLLOW R33 IT (R68), FROM VICTORIA STREET TURN RIGHT INTO KARL URN RIGHT INTO R621, FOLLOW R621 TO HATTINGSPRUIT, FROM 22 TO N11 TURN RIGHT ONTO N11 FOLLOW N11 TO NEWCASTLE, DW R34 TO VREDE, FOLLOW R34 TO COMELIA (R103), FOLLOW IRG, FOLLOW N3 TO JOHANNESBURG, FROM N3 TURN LEFT ONTO OLLOW INTO END STREET, FROM END STREET OFF RAMP ONTO ET STREET TURN LEFT INTO COMMISSIONER STREET (R24), FROM EET (M9) TURN RIGHT INTO DEVILLERS STREET, FROM DEVILLERS RD STREET JOHANNESBURG RAILWAY STATION TAXI RANK.
	ALTERNATIVE : TO WILSON STF LANDMAN STRE HATTINGSPRUI BYPASS, FROM STREET, FROM TO STANDERT STREET, FROM HEILDELBURG,	REET, DUNDEE, FROM WILSON STREET TURN L EET (R68), FROM KARL LANDMAN STREET FOLL T FOLLOW R621 TO DANNHAUSER, FROM DAN NEWCASTLE BYPASS FOLLOW N11 TO VOLKS JOUBERT STREET TURN RIGHT INTO DAN PIEL DN (BOTHA STREET), FROM BOTHA STREET TU KROG STREET EXIT STANDERTON ON R23 FO	LEFT INTO VICTORIA S LOW R68, FROM R68 TI NHAUSER FOLLOW R6 RUS (LAINGSNEK STR NAAR STREET (R543), JRN LEFT INTO LOMBA LLOW R23 PAS GREYL NNNESBURG, FOLLOW	ITO R33 POMEROY, FOLLOW R33 TO HELPMEKAAR, FOLLOW R33 TREET (R68), FROM VICTORIA STREET TURN RIGHT INTO KARL URN RIGHT INTO R621 FOLLOW R621 TO HATTINGSPRUIT, FROM 21 TO N11, TURN RIGHT N11, FOLLOW N11TO NEWCASTLE EET), FROM LAINGSNEK STREET TURN LEFT INTO JOUBERT FROM DAN PIENAAR STREET TURN RIGHT ONTO R23 FOLLOW R23 VARD STREET, FROM LOMBAARD STREET TURN LEFT INTO KROG INGSTAD, FOLLOW R23 PASS BALFOUR, FOLLOW R23 TO N3 TO JOHANNESBURG, FROM N3 TURN LEFT ONTO M2, FROM M2 END STREET
12.2	2001BC2001BC0	00053078 - POMEROY TO TUGELA FERRY.		
10.0			O R33 FOLLOW R33 TO	O TUGELA FERRY TAXI RANK OFF- LOAD & LOAD AND RETURN
12.3		0053084 - POMEROY TO DUNDEE		
	DUNDEE, FROM LOCAL AND LOA	I WILSON STREET (R68) TURN RIGHT INTO VIC AD AND RETURN.	TORIA STREET (R68), F	R33 TO HELPMEKAAR, FOLLOW R33 TO WILSON STREET, FROM VICTORIA STREET (R68) TURN LEFT INTO TAXI RANK OFF
12.4	LOAD AND LOA		IGHT TO MACHIJANE R	I LEFT INTO R33, TURN RIGHT P363(EMZWENI) PASS EMSITHA OFF COAD OFF LOAD AND LOAD, MKHAMU OFF LOAD AND LOAD, TURN
12.5	PASS MOZANE		F LOAD AND LOAD, FO	OW R33 PASS BHOVINI TURN LEFT TO P32 OFF LOAD AND LOAD,)LLOW HELPMEKAAR ROAD (P32) AND TURN LEFT P361 PASS ?ETURN BACK USING THE SAME ROUTE.
12.6	FROM POMERC	IS115184 - POMEROY TO EMTHALENI Y TAXI RANK TURN LEFT INTO R33, FOLLOW R S OFF LOAD AND LOAD, PASS EMTHALENI OFF		2287, PASS GORDIN OFF LOAD AND LOAD, GO STRAIGHT WITH D RETURN USING THE SAME ROUTE.
12.7	KZNNRCBC6011 PICK AND DROF KWAMNYOVU P	NS115215 - FROM POMEROY TAXI RANK TURN P, FOLLOW P281 PASS KWASHANGASE PICK AN	LEFT INTO R33, FOLLC ND DROP, FOLLOW P28	W R33, TURN RIGHT INTO P281, FOLLOW P281 PASS ESTHUBINI 81 PASS GUNJANE OFF LOAD AND LOAD, FOLLOW P281 PASS A OFF LOAD AND LOAD UP TO EMANGWENI, ESDIBE PICK AND
12.8	FROM POMERC LOAD, FOLLOW			R33 THEN TURN RIGHT INTO P281 PASS ESTHUBINI OFFLOAD AND MNYOVU OFFLOAD AND LOAD, PASS EMZWENI PICK AND DROP
12.9	PASS GWAMAN D1273 FOLLOW	DA PICK AND DROP, PASS MAKHANKANÈ PICK D1273 PASS EMBONGOLWENI PICK AND DROF	AND DROP, PASS MQ P, PASS ESKHALENI PI	I LEFT INTO R33 FOLLOW R33 TO ROAD FOUR PICK AND DROP, AWENI PICK AND DROP, PASS CHWAKA THEN TURN LEFT INTO CK AND DROP PASS ESDAKENI PICK AND DROP, PASS ND DROP AND RETURN BACK USING THE SAME ROUTE.
12.10	GWAMANDA PIO	CK AND DROP, PASS MAKHANKANE PICK AND I PASS EMBONGOLWENI PICK AND DROP, PASS	DROP, PASS MQAWEN	I LEFT INTO R33 FOLLOW R33 UP TO ROAD FOUR PICK AND DROP II PICK AND DROP, PASS CHWAKA THEN TURN LEFT INTO D1273 IRN RIGHT TO KWAGXOBANYAWO PICK AND DROP AND RETURN
12.11	FROM POMERC GWAMANDA PIC		N LEFT P365 PASS NTIL	R33 TO ROUD FOUR PICK AND DROP TURN LEFT INTO P365 LI PICK AND DROP PASS EHAWINI, EMNGENI, EMAZABELA,
12.12	FROM POMERC AND DROP, PAS PASS EMBONG	S MAKHANKANE PICK AND DROP, PASS MQAV	WENI PICK AND DROP, DLLOW D1273 THEN TU	33 TO ROAD FOUR PICK AND DROP, FOLLOW GWAMANDA PICK PASS CHWAKA THEN TURN LEFT INTO D1273 FOLLOW D1273 IRN RIGHT KWADUMA PICK AND DROP PASS OSIZWENI PICK AND RN BACK USING THE SAME ROUTE.





REGION: ALL

13 KZPRERC2802469 - POMEROY TO GREYTOWN FROM GREYTOWN TAXI RANK (SHEPSTONE STREET) TURN LEFT INTO R33 FOLLOW R33 PASS TUGELA FERRY PASS KOPI, PASS KEATES DRIFT, PASS NGOME AND DROP OFF, FOLLOW R33 THEN TURN RIGHT INTO R74, FOLLOW R74 AND TURN LEFT INTO BELL STREET AND TURN LEFT INTO SARGEANT STREET UP TO GREYTOWN TAXI RANK DROP OFF AND PICK UP AND RETURN USING THE SAME ROUTE.

		transport Department: Transport Province of KwaZulu-Natal		GAZETTE LGKZNG46-2023-FEB REGION: ALL	
1)	Application Nun	nber: APP0150572	2)	Gazette Number: LGKZNG46-2023-FEB	
3)	Applicant: ZB G ID NO. 57020756	AMEDE	4)	Applicant Address: P.O BOX 2147 EMONDLO	
	Existing Licence ID NO. NOT APP	e Holder: NOT APPLICABLE PLICABLE	6)	3105 Existing Licence Holder Address: NOT APPLICABLE	
7)	Type of applicat	tion: NEW OPERATING LICENCE	8)	Operating Licence Number: LGKZN0303000422	
.,	Vehicle Type: M		o) 10)	1 X 15 (SEATED) + 0 (STANDING)	
	Region: UTHUK		10)		
, 12.1	2202DH2202DH0	00051110 - LADYSMITH TO WEENEN.			
	INBOUND.				
	ALONG N11, INT LEFT INTO RETI		O R74, PROCEED AL	O LYELL STREET, ALONG LYELL STREET, TURN LEFT INTO N11, .ONG R74, TURN LEFT INTO ANDRIES PRETORIUS STREET, TURN .N.	
	OUTBOUND.				
		EED AND TURN RIGHT INTO R103, PROCEED INT		, TURN LEFT INTO ANDRIES PRETORIOUS STREET, TURN RIGHT INTO N11, INTO LYELL STREET, TURN EIGHT INTO LYELL STREET	
12.2	FROM LYELL ST	FO R616 PROCEED ALONG R616 TURN LEFT INTO	ET, TURN LEFT INTO	D LYELL STREET, TURN LEFT INTO N11 AND PROCEED ALONG N11, R616 PROCEED AND TURN LEFT INTO R74 AND TURN RIGHT	
		ON TAXI RANK TURN LEFT INTO R74, TURN RIGH D N11 AND PROCEED ALONG N11 AND TURN INTO		EED ALONG R600 TURN RIGHT INTO R616 TURN LEFT INTO R103 ITIL THE TAXI RANK.	
12.3	2100BF2202C71	0051117 - LADYSMITH TO GREYTOWN.			
	INBOUND.				
				LL STREET, TURN LEFT INTO N11 AND PROCEED ALONG N11 AND LL STREET, TURN INTO UMHLANGEINI TAXI RANK IN GREYTOWN.	
	OUTBOUND.				
				MUDEN ROAD AND PROCEED ALONG MUDEN ROAD AND TURN AND PROCEED ALONG N11, TURN INTO LYELL STREET TAXI	
12.4	2100BF2100F510	0051118 - LADYSMITH TO NEWCASTLE.			
	INBOUND.				
	ROAD TURN INT		LONG NEWCASTLE	LL STREET, TURN LEFT INTO CRAWSHAW ROAD, CRAWSHAW ROAD N11 AND TURN LEFT INTO ATTEN STREET AND TURN INTO	
	OUTBOUND.				
	NEWCASTLE RC		11 TURN RIGHT INT	ND STREET, TURN RIGHT INTO ATTEN STREET, TURN RIGHT INTO O THOMPSON ROAD ALONG THOMPSON ROAD INTO ILLING ROAD AW ROAD INTO I YELL STREET TAXI RANK	
12.5	-	0051119 - LADYSMITH TO DUNDEE.			
	INBOUND.				
	FROM LYELL STREET TAXI RANK TURN LEFT INTO QUEEN STREET, TURN INTO LYELL STREET, TURN INTO CRAWSHAW ROAD INTO NEWCASTLE ROAD N11 PROCEED ALONG NEWCASTLE ROAD N11 AND TURN RIGHT INTO R602 ROAD ELANDSLAAGTE ALONG R602 ROAD TURN RIGHT INTO R614 AND TURN RIGHT INTO R68 KARILANDMAN STREET, TURN LEFT INTO VICTORIA STREET, TURN LEFT INTO SMITH STREET AND PROCEED ALONG SMITH STREET AND TURN LEFT INTO DUNDEE TAXI RANK.				
	OUTBOUND.				
	R68 TURN RIGH	T INTO KARILANDMAN STREET R68 TURN LEFT IN DAD N11 AND PROCEED ALONG NEWCASTLE ROA ID DROP OFF AND TURN RIGHT INTO ALFRED ST	NTO R614 AND PRO AD N11 TURN LEFT	REET, AND RIGHT INTO VICTORIA STREET R68. VICTORIA STREET CEED ALONG R614 TURN LEFT INTO R602. TURN LEFT INTO INTO THOMPSON ROAD. FROM THOMPSON ROAD TURN INTO ONG ALFRED STREET AND TURN LEFT INTO CRAWSHAW ROAD	

		transport Department: Transport Province of KwaZulu-Natal	GAZETTE LGKZNG46-2023-FEB REGION: ALL			
12.6	2202DH2202EN1	0051257 - LADYSMITH TO ESTCOURT.				
	INBOUND.					
		REET TAXI RANK, TURN LEFT INTO QUEEN STRE ET, TURN LEFT INTO ESTCOURT TAXI RANK.	EET, TURN LEFT INTO LYELL STREET, TURN LEFT INTO R103, PROCEED R103 INTO			
	OUTBOUND.					
		RT TAXI RANK, TURN LEFT INTO ALEXANDRA STA INTO LYELL STREET, ALONG LYELL STREET, AN	REET, TURN LEFT INTO HARDING STREET, INTO R103, PROCEED ALONG R103, TURN D TURN RIGHT INTO LYELL STREET.			
12.7	FROM LYELL ST INTO R103, PRO TURN LEFT INTO	CEED ALONG R103, TURN LEFT INTO N3, PROCE D BOOM STREET, LEFT INTO RETIEF STREET, TU	EET, TURN LEFT INTO LYELL STREET, ALONG LYELL STREET, TURN LEFT INTO N11, EED ALONG N3, TURN RIGHT INTO CHURCH STREET, TURN RIGHT INTO EAST STREET, INR RIGHT INTO PIETERMARITZ STREET, TURN LEFT INTO BOSHOFF STREET, TURN URN LEFT INTO PIETERMARITZ STREET, TURN LEFT INTO PINE STREET TAXI RANK			
	LEFT INTO BOS	HOFF STREET, INTO THE CIRCLE, PROCEED ALC	EET, TURN LEFT INTO WEST STREET, TURN RIGHT INTO VICTORIA STREET, TURN DNG, TURN LEFT INTO N3 FREEWAY, PROCEED ALONG N3 FREEWAY, TURN LEFT INTO TREET, ALONG LYELL STREET, TURN RIGHT INTO LYELL STREET TAXI RANK			
12.8		0051113 - LADYSMITH TO HARRISMITH.				
	INBOUND.					
	FROM LYELL ST LYELL STREET	TAXI RANK, TURN LEFT INTO QUEEN STREET, TU	EET, TURN LEFT INTO KEATES STREET, TURN RIGHT INTO PORT ROAD, OR FROM JRN LEFT INTO LYELL STREET, TURN RIGHT INTO KING STREET, ALONG KING STREET, DNG HARRISMITH ROAD R103 INTO HARRISMITH ROAD R103, INTO HARRISMITH TAXI			
	OUTBOUND.					
	FROM HARRISM	ITH TAXI RANK IN MARCHECHNIA STREET CORN IAD R103, INTO PORT ROAD, INTO KING STREET	NER, GARVODE STREET, INTO HARRISMITH STREET ROAD R103, PROCEED ALONG , ALONG KING STREET, TURN RIGHT INTO LYELL STREET RANK.			
12.9	2100BF7203CE1 INBOUND FROM INTO HARRISMI ALONG MAMLOO APPROVED TAX ROAD, PROCEE	0051114 - LADYSMITH TO QWAQWA I: LYELL STREET TAXI RANK, TURN LEFT INTO QI TH R103, ALONG HARRISMITH R103 ROAD, INTO T STREET INTO PHUTHADITSHABA, CORNER MAMDOI I RANK IN PHUTHADITSHABA, CORNER MAMDOI	UEEN STREET, TURN LEFT INTO DEATE STREET, INTO HARRISMITH ROAD, TURN LEFT R527 PROCEED R527, TURN LEFT INTO MOMLOOT STREET QWAQWA, PROCEED AMDOI STREET AND MOTEBANG STREET TAXI RANK IN QWAQWA OUTBOUND FROM STREET AND MOTEGANG STREET, INTO MAMPOI STREET, TURN RIGHT INTO R527 EET, INTO HARRISMITH ROAD R103, PROCEED ALONG HARRISMITH R103, INTO PORT			
12.10	2100BF21001910051115 - LADYSMITH TO BERGVILLE INBOUND: FROM LYELL STREET TAXI RANK, TURN LEFT INTO LYELL STREET, ALONG LYELL STREET, TURN LEFT INTO N11, ALONG N11, TURN RIGHT INTO R616, PROCEED ALONG R616, TURN LEFT INTO R74, TURN LEFT INTO KINGSWAY STREET, TURN RIGHT INTO SOUTH STREET, TURN LEFT INTO WEST STREET, ALONG WEST STREET, TURN LEFT INTO APPROVED TAXI RANK IN BERGVILLE OUTBOUND: FROM APPROVED TAXI RANK IN BERGVILLE, INTO HIGH STREET, TURN RIGHT INTO SHAWATT STREET, TURN RIGHT INTO SOUTH STREET, TURN LEFT INTO KINGSWAY STREET, TURN RIGHT INTO R74, TURN RIGHT INTO R616, PROCEED ALONG R616, TURN LEFT INTO R103, TURN LEFT INTO N11, INTO LYELL STREET, TURN RIGHT INTO LYELL STREET TAXI RANK					
12.11	2202DH21004R1 INBOUND:	0051120 - LADYSMITH TO DURBAN				
	R103 TURN LEF ALONG CROMP	T INTO N3 AND PROCEED ALONG AND TURN LEF	IET, TURN INTO LYELL STREET, TURN INTO N11 AND INTO R103 AND PROCEED ALONG IT INTO PINETOWN OLD MAIN ROAD, TURN INTO CROMPTON ROAD AND DROP OFF NTO OLD DUTCH ROAD TURN INTO ALICE STREET TURN LEFT INTO UMNGENI ROAD ANK.			
	FROM OSBORN		'ENUE AND JOIN EPSOME ROAD INTO UMNGENI ROAD AND TURN RIGHT INTO N RIGHT INTO N11 TURN INTO LYELL STREET TAXI RANK.			
12.12	2100BF2202EY0	0051121 - LADYSMITH TO COLENSO.				
	INBOUND.					
	ALONG N11, INT		EET, TURN LEFT INTO LYELL STREET, ALONG LYELL STREET, TURN LEFT INTO N11, O R74, PROCEED ALONG R74, TURN LEFT INTO RETIEF STREET, TURN LEFT INTO			
	OUTBOUND.					
	INTO PRETORIL		TURN RIGHT INTO BELL STREET, TURN RIGHT INTO RETIEF STREET, TURN RIGHT 103, PROCEED ALONG R103, TURN LEFT INTO N11, INTO LYELL STREET, TURN RIGHT			
12.13	FROM LADYSMI HARRISMITH,W/	ARDEN, VILLIERS, HEIDELBERG, DROP AT VOSLOO	UEEN STREET,LYELL STREET,KING STREET,PORT STREET,R103 TO N3,VIA DRUS TO JOHANNESBURG,VIA M2 WEST TO HARROW ROAD,COMMISSIONER JRNED TO THE SAME ROUTE BACK TO LADYSMITH.			
12.14	2100BF2202EN1	0051111 - LYELL STREET TO ESTCOURT				
		REET TAXI RANK, TURN LEFT INTO QUEEN STRE ET, TURN LEFT INTO ESTCOURT TAXI RANK.	EET, TURN LEFT INTO LYELL STREET, TURN LEFT INTO R103, PROCEED R103 INTO			
		RT TAXI RANK, TURN LEFT INTO ALEXANDRA STI INTO LYELL STREET, ALONG LYELL STREET, AN	REET, TURN LEFT INTO HARDING STREET, INTO R103, PROCEED ALONG R103, TURN D TURN RIGHT INTO LYELL STREET TAXI RANK.			

		transport Department: Transport Province of KwaZulu-Natal		GAZETTE LGKZNG46-2023-FEB REGION: ALL
1)	Application Num	ber: APP0150574	2)	Gazette Number: LGKZNG46-2023-FEB
3)	Applicant: DS M. ID NO. 48102702 Association: WA		4)	Applicant Address: FITTY PARK LADYSMITH 3370
5)	Existing Licence ID NO. NOT APP	Holder: NOT APPLICABLE LICABLE	6)	Existing Licence Holder Address: NOT APPLICABLE
7)	Type of applicati	on: NEW OPERATING LICENCE	8)	Operating Licence Number: NOTAVAILABLE
9)	Vehicle Type: MI	NIBUS	10)	1 X 15 (SEATED) + 0 (STANDING)
11)	Region: UTHUKE	ELA		
12.1	EZIHLABATHINI, VAALKOP, SPAN N11, STRAIGHT 1 ILLING ROAD TA ALTERNATIVE: F SGWEJE SECON EKUVUKENI, TO	TURN LEFT TO HELPMEKAAR ROAD, SGWÉJE SECOJ DIKRONI, BACK TO HELPMEKAAR ROAD TO EKUVUKE O CRAWSHAW STREET, TO LYLLE STREET TURN LEI KI RANK AND RETURN. ROM UITVAL TAXI RANK, ESAMBANENI P361, DOUGL) DARY SCHOOL BACK TO HELPMEKAAR ROAD, TURN WAAIHOEK NOCHAZA, FITTY PARK, BACK TO HELPMI	NDARY SCHOO ENI TO WAAIHO FT TO PLAZA T AS MAWENI HIO LEFT TO SOMS EKAAR ROAD, S	, THOLENI, SLANFORD DOUGLAS, MAHWENI HIGH SCHOOL, L, BACK TO HELPMEKAAR ROAD TURN LEFT TO SOMSHOEK EK NOQHAZA, FITTY PARK, BACK TO HELMEKAAR ROAD, JOIN AXI RANK (DROP OFF AND PICK UP), BACK LYLLE STREET TO SH SCHOOL, EZIHLABATHINI, TURN LEFT TO HELPMEKAAR ROAD, SHOEK, SPANDITHON, BACK TO HELPMEKAAR ROAD, TO STEDVILLE (DROP OFF AND PICK UP), STRAIGHT TO CRAWSHAW BACK TO LYLLE STREET TO ILLINGS ROAD TAXI RANK AND
12.2	FROM EKUVUKE			STRAIGHT TO CRAWSHAW STREET TOLYLLE STREET, TURN LEFT T TO ILLING STREET TAXI RANK AND RETURN ALONG THE SAME
12.3	FROM WAAIHOE PASSENGERS B/ ALTERNATIVE: FROM WAAIHOE	ACK TO LYLLE STREET TO ILLING ROAD TAXI RANK A	ND RETURN AL	ET TURN TO PLAZA TAXI RANK DROP OFF AND PICK UP .ONG THE SAME ROUTE. O FAIRDOUGH STREET, TURN RIGHT TO HYDE STREET INTO IEET, RIGHT DIAMANA STREET, CONVENT STREET TURN RIGHT
	TO MURCHISON		ROSS MURCHI	SON TO PORT ROAD, LEFT TO BATTERY STREET, TO HOSPITAL

		transport Department: Transport Province of KwaZulu-Natal		GAZETTE LGKZNG46-2023-FEB REGION: ALL
1)	Application Nur	nber: APP0150576	2)	Gazette Number: LGKZNG46-2023-FEB
-,	Applicant: DC T ID NO. 81022554 Association: W/		4)	Applicant Address: NO.6 MULCOM ROAD HOSPITAL PARK LADYSMITH 3370
	Existing Licence ID NO. NOT APP	e Holder: NOT APPLICABLE °LICABLE	6)	Existing Licence Holder Address: NOT APPLICABLE
7)	Type of applicat	tion: NEW OPERATING LICENCE	8)	Operating Licence Number: NOTAVAILABLE
9)	Vehicle Type: M	INIBUS	10)	1 X 15 (SEATED) + 0 (STANDING)
11)	Region: UTHUK	ELA		
12.1	2202DH2202DH0	0055740 - UITVAL TO LADYSMITH	·	
	LEFT TO HELPN BACK TO HELPN	IEKAAR ROAD , SGWEJE SECONDARY SCHOOL, BACK T IEKAAR ROAD TO EKUVUKENI TO WAAIHOEK NOQHAZA	O HELPMEKA	RD DOUGLAS, MAHWENI HIGH SCHOOL, EZIHLABATHINI, TURN VAR ROAD TURN LEFT TO SOMSHOEK VAALKOP, SPANDIKRONI, K, BACK TO HELMEKAAR ROAD , JOIN N11, STRAIGHT TO FF), BACK LYLLE STREET TO ILLING ROAD TAXI RANK AND
	SGWEJE SECON EKUNUKENI, TO	DARY SCHOOL BACK TO HELPMEKAAR ROAD, TURN LE	EFT TO SOMS (AAR ROAD, S	3H SCHOOL, EZIHLABATHINI, TURN LEFT TO HELPMEKAAR ROAD, SHOEK, SPANDITHON, BACK TO HELPMEKAAR ROAD, TO STEDVILLE (DROP OFF), STRAIGHT TO CRAWSHAW STREET TO STREET TO ILLINGS ROAD TACXI RANK AND RETURN.
12.2	2202DH2202DH0	0055744 - WAAIHOEK TO LADYSMITH		
	FROM WAAIHOEK NOQHAZA, TO HELPMEKAAR ROAD N11, CRAWSHAW, LYLLE STREET, TURN TO PLAZA TAXI RANK (DROP OFF ONLY), BACK TO LYLLE STREET, TO ILLING ROAD TAXI RANK AND RETURN ALONG THE SAME ROUTE.			
	STREET INTO C TURN RIGHT TC	F.C.C, BACK TO HYDE STREET AND FAIRDOUGH STREE	ET , LEFT TO	AD, TURN LEFT TO FAIRDOUGH STREET, TURN RIGHT TO HYDE EGERTON STREET, RIGHT DIAMANA STREET, CONVENT STREET OSS MURCHISON TO PORT ROAD, LEFT TO BATTERY STREET, TO E. (ONLY DROP OFF).
12.3	2207DB2202DH1	0055741 - EKUVUKENI TO LADYSMITH		
		ENI, TO WAAIHOEK, NOQHAZA, FITTY PARK TO HELPME RANK (DROP OFF), AND BACK TO LYLLE STREET, TO ILI		, STRAIGHT TO CRAWSHAW STREET TO LYLLE STREET, TURN I TAXI RANK AND RETURN ALONG THE SAME ROUTE.

		transport Department: Transport		GAZETTE LGKZNG46-2023-FEB REGION: ALL
	Stall	Province of KwaZulu-Natal		REGION. ALL
1)	Application Nun	iber: APP0150580	2)	Gazette Number: LGKZNG46-2023-FEB
3)	Applicant: ED M ID NO. 60040655 Association: MA		4)	Applicant Address: P.O BOX 1075 VOLKRUST 2470
5)	Existing Licence ID NO. NOT APP	• Holder: NOT APPLICABLE LICABLE	6)	Existing Licence Holder Address: NOT APPLICABLE
7)	Type of applicat	ion: NEW OPERATING LICENCE	8)	Operating Licence Number: NOTAVAILABLE
9)	Vehicle Type: M	INIBUS	10)	1 X 15 (SEATED) + 0 (STANDING)
11)	Region: AMAJU			
12.1		057657 - NEWCASTLE TO VEREENIGING		
	AND TURN LEFT ENTER THE GEN APPROVED VER	TO ROAD R34 TURN RIGHT TO R103 AND TURN LEFT TO R IGHERTZOG STREET TURN RIGHT WITH STADICITY AND TO EENIGING TAXI RANK AND RETURN USING THE SAME ROU	851 AND T URN LEFT	TO 34 KIRKLAND STREET AND TURN LEFT TO 31 ALLEN STREET 'URN RIGHT TO ROAD N3 AND TURN LEFT R54 TO VEREENIGING ' TO UNION STREET AND TURN LEFT TO BEACON FIELD ENTER TO
12.2	2100F571005R10	057656 - NEWCASTLE TO FRANKFORT		
	AND TURN LEFT NAMAHADI STRE	TO ROAD R34 TURN RIGHT TO R103 AND TURN LEFT TO R EET ENTER INTO APPROVED TAXI RANK IN FRANKFORT AN	34 ENTE	TO 34 KIRKLAND STREET AND TURN LEFT TO 31 ALLEN STREET R WITH BACK STREET FRANKFORT WITH RIGHT AND TURN RIGHT RN USING THE SAME ROUTE.
12.3	FROM NEWCAS	057655 - NEWCASTLE TO VREDE ILE TAXI RANK EXIT WITH VOLKTREKKER STREET TURN LI AND TURN RIGHT TO R543 TURN LEFT WITH KERK STREE JRN USING THE SAME ROUTE.	EFT TO 34 T AND TU	4 KIRKLAND STREET TURN LEFT TO 31 ALLEN STREET AND TURN IRN RIGHT WITH CILLERS STREET TO APPROVED VREDE TAXI
12.4	FROM NEWCAS			STREET TURN LEFT TO31 ALLEN STREET AND TURN LEFT TO SDORP TAXI RANK AND RETURN USING THE SAME ROUTE.
12.5	2100F58201I4100	57649 - NEWCASTLE TO PIET RETIET		
	AND TURN LEFT AMABOLA ENTE	VOLKRUST ROAD N11 ROAD TO VOLKRUST WITH LAINGSI	NEK STRI ET AND T	TO R34 KIRKLAND STREET AND TURN LEFT TO 31 ALLEN STREET EET AND TURN RIGHT TO ROAD R543 TO WAKKERSTROOM TO URN WITH WEST END STREET AND TURN LEFT WITH BRAND N PIET RETIEF AND RETURN USING THE SAME ROUTE.
12.6	FROM NEWCAS ENTER TO VOLK TO MARGEZON SCHWEPING ST	RUST WITH LAINGSNEK TO AMEEFOORT N11 ENTER WITH ENTER WITH R39 TURN RIGHT TO R17, TURN RIGHT TO R3	I SCHEPII 39 TO BET	O R34 KIRKLAND STREET AND TURN LEFT TO 31 ALLEN STREET NG STREET, TURN LEFT TO SYBRANDS VAN NIE KERK STREET R39 THAL TURN LEFT N17 ERMELO ROAD ENTER TO BETHAL IT TO CLER STREET TO APPROVED TAXI RANK TO BETHAL AND
12.7	2100F582026010	057648 - NEWCASTLE TO ERMELO		
	AND TURN LEFT ERMELO WITH K APPROVED ERM	TO JOIN N11 ROAD TO VOLKRUST ENTER TO VOLKRUST N IRK STREET AND TURN RIGHT TO JOUBERT STREET AND IELO TAXI RANK AND RETURN USING THE SAME ROUTE.	NITH LAIN	TO 34 KIRKLAND STREET AND TURN LEFT TO 31 ALLEN STREET IGSNEK STREET AREMESFORT ENTER WITH N11 ROAD TO FT TO ENNIS STREET AND TURN RIGHT TO NAUDE STREET TO
12.8	FROM NEWCAS	AD VOLKRUST ENTER TO VOLKRUST WITH LAINGNEK STR	REET, TUP	KIRKLAND STREET AND TURN LEFT TO 31 ALLEN STREET, TURN RN LEFT TO SAREL CILLIERS STREET AND TURN RIGHT INTO URN RIGHT TO LAINGSNEK STREET RETURNING USING THE SAME
12.9	2100F58203DW1	0057647 - NEWCASTLE TO SECUNDA		
	TURN LEFT TO J RIGHT TO DANP TO BOUMANN S	OIN N11 ROAD TO VOLKRUST ENTER TO VOLKRUST WITH IENAAR STREET ROAD R23 ENTER TO STANDERTON WITH	LAINGSN I BOTHA S GHT TO A	14 KIRKLAND STREET AND TURN LEFT TO 31 ALLEN STREET AND IEK STREET AND TURN LEFT TO JOUBERT STREET AND TURN STREET AND TURN RIGHT TO LOMBATH STREET AND TURN LEFT I. ULTHULI STREET AND TURN LEFT TO SEOKODIBENG ENTER TO ROSSEAU RETURNING THE SAME ROUTE.
12.10	2100F58207B610	057659 - NEWCASTLE TO AMERSFOORT		
		DLKRUST ENTER VOLKRUST WITH LAINGSNEK STREET N1		KIRKLAND STREET AND TURN LEFT TO 31 ALLEN STREET AND JOIN FOORT ENTER WITH SCHEDING STREET INTO APPROVED TAXI
12.11	FROM NEWCAST TO JOIN ROAD N STREET ROAD F	111 TO VOLKRUST TO ENTER VOLKRUST WITH LAINGSNEK	STREET	4 KIRKLAND STREET AND TURN LEFT 31 ALLEN STREET AND TURN AND TURN LEFT TO JOUBERT AND TURN RIGHT TO DANPIENAAR ' STREET ENTER TO APPROVED STRANDERTON TAXI RANK EXIT
12.12	2202BQ8203FF10	0189337 - NEWCASTLE TO WITBANK		
	ENTER VOLKRU R39 TO MARGEZ	ST WITH LAINGSNEK STREET TO AMESFOORT N11 ENTER ON ENTER WITH R39 TURN RIGHT TO R17 TURN LEFT TO I	WITH SC	O 34 KIRKLAND STREET AND TURN LEFT INTO 31 ALLENSTREET HEOING STREET TURN LEFT TO SYBRAND VAN NIE KERK STREET ETHAL ENTER WITH R545.
12.13	FROM MADADEN PASS MAGISTRA STATION KARBO	TE OFFICE PROCEED TO TURN RIGHT AT INGAGANE RIVE	R PROCE	SECTION 5 AND SECTION 2 TURN RIGHT TO MAJUBA COLLEGE EED TO MATUKUZA ROBOT PROCEED STRAIGHT TO RAILWAY I STREET TO NEWCASTLE LEFT R34 RIGHT R103 RIGHT N3 RIGHT



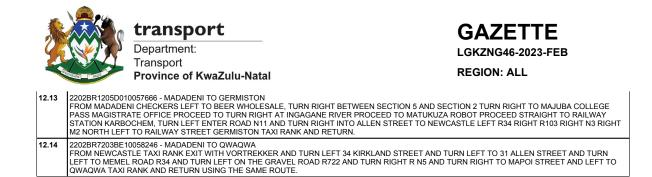
1		transport			GAZETTE LGKZNG46-2023-FEB	
R		Transport Province of KwaZulu-	Natal		REGION: ALL	
1)	Application Num	ber: APP0150581		2)	Gazette Number: LGKZNG46-2023-FEB	7
3)	Applicant: ED M ID NO. 60040655	NGOMEZULU	SOCIATION	4)	Applicant Address: P.O BOX 1075 VOLKRUST 2470	
	Existing Licence ID NO. NOT APP	Holder: NOT APPLICABLE LICABLE		6)	Existing Licence Holder Address: NOT APPLICABLE	
7)	Type of applicat	on: NEW OPERATING LICEN	NCE	8)	Operating Licence Number: NOTAVAILABLE	
9)	Vehicle Type: M	NIBUS		10)	1 X 15 (SEATED) + 0 (STANDING)	
11)	Region: AMAJUE					
12.1	2100F51205S210	057657 - NEWCASTLE TO VEREI	ENIGING			
	AND TURN LEFT ENTER THE GEN	TO ROAD R34 TURN RIGHT TO	R103 AND TURN LEFT TO R5 HT WITH STADICITY AND TUR	1 AND T RN LEFT	I TO 34 KIRKLAND STREET AND TURN LEFT TO 31 ALLEN STREET TURN RIGHT TO ROAD N3 AND TURN LEFT R54 TO VEREENIGING TO UNION STREET AND TURN LEFT TO BEACON FIELD ENTER TO	0
12.2	2100F571005R10	057656 - NEWCASTLE TO FRAN	KFORT			
	AND TURN LEFT NAMAHADI STRE	TO ROAD R34 TURN RIGHT TO ET ENTER INTO APPROVED TA	R103 AND TURN LEFT TO R3 XI RANK IN FRANKFORT AND	4 ENTER	T TO 34 KIRKLAND STREET AND TURN LEFT TO 31 ALLEN STREET ER WITH BACK STREET FRANKFORT WITH RIGHT AND TURN RIGHT IRN USING THE SAME ROUTE.	ŗ
12.3	FROM NEWCAST		TREKKER STREET TURN LEF		34 KIRKLAND STREET TURN LEFT TO 31 ALLEN STREET AND TURN URN RIGHT WITH CILLERS STREET TO APPROVED VREDE TAXI	
12.4	FROM NEWCAST		ER STREET TURN LEFT TO 34		STREET TURN LEFT TO31 ALLEN STREET AND TURN LEFT TO SDORP TAXI RANK AND RETURN USING THE SAME ROUTE.	
12.5	FROM NEWCAST STRAIGHT. TURN STRAIGHT TO CH PROCEED STRA	I LEFT AT KIRKLAND STREET, T IARLESTOWN ENTER LANGS NI GHT TO VUKUZAKHE TOWN SH	JS STREET, TURN RIGHT AT ' TURN LEFT INTO ALLEN STRE EL STREET AT VOLKRUST PF IIP PROCEED ALONG R543 EI	EET PRO ROCEED NTER VA	TREKKER STREET, TURN LEFT INTO ALLEN STREET PROCEED OCEED STRAIGHT, TURN LEFT NEAR RTI OFFICE ROAD PROCEED D STRAIGHT, TURN RIGHT AT DE KOCK STREET INTO R543, VAN REBECK STREET AT WAKKERSTROOM, TURN LEFT AT KRUGE STRAIGHT VIA DUIKERS DORP (MABLOLA)	
12.6	FROM NEWCAST ENTER TO VOLK TO MARGEZON SCHWEPING STR	RUST WITH LAINGSNEK TO AME ENTER WITH R39 TURN RIGHT	REKKER STREET AND TURN EEFOORT N11 ENTER WITH S TO R17, TURN RIGHT TO R39	SCHEPIN TO BET	TO R34 KIRKLAND STREET AND TURN LEFT TO 31 ALLEN STREET ING STREET, TURN LEFT TO SYBRANDS VAN NIE KERK STREET R3 THAL TURN LEFT N17 ERMELO ROAD ENTER TO BETHAL IHT TO CLER STREET TO APPROVED TAXI RANK TO BETHAL AND	39
12.7	2100F582026010	057648 - NEWCASTLE TO ERME	LO			
	AND TURN LEFT ERMELO WITH K APPROVED ERM	TO JOIN N11 ROAD TO VOLKRU IRK STREET AND TURN RIGHT ELO TAXI RANK AND RETURN U	JST ENTER TO VOLKRUST WI TO JOUBERT STREET AND TU JSING THE SAME ROUTE.	ITH LAIN	T TO 34 KIRKLAND STREET AND TURN LEFT TO 31 ALLEN STREET INGSNEK STREET AREMESFORT ENTER WITH N11 ROAD TO EFT TO ENNIS STREET AND TURN RIGHT TO NAUDE STREET TO	
12.8	FROM NEWCAST LEFT TO N11 RO	AD VOLKRUST ENTER TO VOLK	REKER STREET, TURN LEFT	ET, TUR	4 KIRKLAND STREET AND TURN LEFT TO 31 ALLEN STREET, TURN IRN LEFT TO SAREL CILLIERS STREET AND TURN RIGHT INTO TURN RIGHT TO LAINGSNEK STREET RETURNING USING THE SAM	
12.9	2100F58203DW1	0057647 - NEWCASTLE TO SECU	JNDA			
	TURN LEFT TO J RIGHT TO DANP TO BOUMANN S	OIN N11 ROAD TO VOLKRUST E ENAAR STREET ROAD R23 ENT REET R50 AND TURN RIGHT TO	ENTER TO VOLKRUST WITH L TER TO STANDERTON WITH E D ROAD R546 AND TURN RIGI	AINGSN BOTHA S HT TO A	34 KIRKLAND STREET AND TURN LEFT TO 31 ALLEN STREET AND NEK STREET AND TURN LEFT TO JOUBERT STREET AND TURN STREET AND TURN RIGHT TO LOMBATH STREET AND TURN LEFT A LUTHULI STREET AND TURN LEFT TO SEOKODIBENG ENTER TO E ROSSEAU RETURNING THE SAME ROUTE.	
12.10	2100F58207B610	057659 - NEWCASTLE TO AMER	RSFOORT			
		DLKRUST ENTER VOLKRUST WI			KIRKLAND STREET AND TURN LEFT TO 31 ALLEN STREET AND JO SFOORT ENTER WITH SCHEDING STREET INTO APPROVED TAXI	íN
12.11	FROM NEWCAST TO JOIN ROAD N STREET ROAD R	11 TO VOLKRUST TO ENTER VO	KTREKER STREET TURN LEFT OLKRUST WITH LAINGSNEK S BOTHA STREET TURN RIGHT	TO VRY	34 KIRKLAND STREET AND TURN LEFT 31 ALLEN STREET AND TUR TAND TURN LEFT TO JOUBERT AND TURN RIGHT TO DANPIENAAR Y STREET ENTER TO APPROVED STRANDERTON TAXI RANK EXIT	۱ ۶
12.12	2202BQ8203FF10	189337 - NEWCASTLE TO WITB	ANK			1
	ENTER VOLKRUS R39 TO MARGEZ	ST WITH LAINGSNEK STREET TO ON ENTER WITH R39 TURN RIG	O AMESFOORT N11 ENTER W 6HT TO R17 TURN LEFT TO R3	VITH SCH	TO 34 KIRKLAND STREET AND TURN LEFT INTO 31 ALLENSTREET CHEOING STREET TURN LEFT TO SYBRAND VAN NIE KERK STREE 3ETHAL ENTER WITH R545.	r
12.13	FROM MADADEN PASS MAGISTRA STATION KARBO	TE OFFICE PROCEED TO TURN	HOLESALE, TURN RIGHT BET I RIGHT AT INGAGANE RIVER ID N11 AND TURN RIGHT INT(PROCE	SECTION 5 AND SECTION 2 TURN RIGHT TO MAJUBA COLLEGE SEED TO MATUKUZA ROBOT PROCEED STRAIGHT TO RAILWAY IN STREET TO NEWCASTLE LEFT R34 RIGHT R103 RIGHT N3 RIGHT	




		transport Department: Transport	_		GAZETTE LGKZNG46-2023-FEB
	STATUTE STUT	Province of KwaZulu-N	latal		REGION: ALL
1)	Application Num	iber: APP0150582		2)	Gazette Number: LGKZNG46-2023-FEB
	Applicant: ED M ID NO. 60040655 Association: MA		DCIATION	4)	Applicant Address: P.O BOX 1075 VOLKRUST 2470
	Existing Licence ID NO. NOT APP	Holder: NOT APPLICABLE LICABLE		6)	Existing Licence Holder Address: NOT APPLICABLE
7)	Type of applicat	ion: NEW OPERATING LICEN	CE	8)	Operating Licence Number: NOTAVAILABLE
9)	Vehicle Type: M	NIBUS		10)	1 X 15 (SEATED) + 0 (STANDING)
	Region: AMAJUE				
12.1		057657 - NEWCASTLE TO VEREE			
	AND TURN LEFT ENTER THE GEN APPROVED VER	TO ROAD R34 TURN RIGHT TO R IGHERTZOG STREET TURN RIGH EENIGING TAXI RANK AND RETU	103 AND TURN LEFT TO R51 T WITH STADICITY AND TUR RN USING THE SAME ROUTE	AND T	TO 34 KIRKLAND STREET AND TURN LEFT TO 31 ALLEN STREET TURN RIGHT TO ROAD N3 AND TURN LEFT R54 TO VEREENIGING T TO UNION STREET AND TURN LEFT TO BEACON FIELD ENTER TO
12.2	2100F571005R10	057656 - NEWCASTLE TO FRANK	FORT		
10.0	AND TURN LEFT NAMAHADI STRE	TO ROAD R34 TURN RIGHT TO R ET ENTER INTO APPROVED TAX	103 AND TURN LEFT TO R34 I RANK IN FRANKFORT AND	ENTER	TO 34 KIRKLAND STREET AND TURN LEFT TO 31 ALLEN STREET R WITH BACK STREET FRANKFORT WITH RIGHT AND TURN RIGHT RN USING THE SAME ROUTE.
12.3	FROM NEWCAST LEFT TO VREDE		REKKER STREET TURN LEF		4 KIRKLAND STREET TURN LEFT TO 31 ALLEN STREET AND TURN JRN RIGHT WITH CILLERS STREET TO APPROVED VREDE TAXI
12.4	FROM NEWCAST		R STREET TURN LEFT TO 34		STREET TURN LEFT TO31 ALLEN STREET AND TURN LEFT TO SDORP TAXI RANK AND RETURN USING THE SAME ROUTE.
12.5	FROM NEWCAST STRAIGHT. TURN STRAIGHT TO CH PROCEED STRA	N LEFT AT KIRKLAND STREET, TU HARLESTOWN ENTER LANGS NE IGHT TO VUKUZAKHE TOWN SHII	S STREET, TURN RIGHT AT V JRN LEFT INTO ALLEN STRE L STREET AT VOLKRUST PR P PROCEED ALONG R543 EN	et pro Oceed Iter VA	REKKER STREET, TURN LEFT INTO ALLEN STREET PROCEED OCEED STRAIGHT, TURN LEFT NEAR RTI OFFICE ROAD PROCEED D STRAIGHT, TURN RIGHT AT DE KOCK STREET INTO R543, IAN REBECK STREET AT WAKKERSTROOM, TURN LEFT AT KRUGER STRAIGHT VIA DUIKERS DORP (MABLOLA)
12.6	FROM NEWCAST ENTER TO VOLK TO MARGEZON SCHWEPING STR	RUST WITH LAINGSNEK TO AME ENTER WITH R39 TURN RIGHT TO	EKKER STREET AND TURN EFOORT N11 ENTER WITH S O R17, TURN RIGHT TO R39	CHEPIN TO BET	O R34 KIRKLAND STREET AND TURN LEFT TO 31 ALLEN STREET NG STREET, TURN LEFT TO SYBRANDS VAN NIE KERK STREET R39 THAL TURN LEFT N17 ERMELO ROAD ENTER TO BETHAL HT TO CLER STREET TO APPROVED TAXI RANK TO BETHAL AND
12.7	2100F582026010	057648 - NEWCASTLE TO ERMEL	0		
	AND TURN LEFT ERMELO WITH K	TO JOIN N11 ROAD TO VOLKRUS	ST ENTER TO VOLKRUST WI O JOUBERT STREET AND TU	TH LAIN	TO 34 KIRKLAND STREET AND TURN LEFT TO 31 ALLEN STREET NGSNEK STREET AREMESFORT ENTER WITH N11 ROAD TO FT TO ENNIS STREET AND TURN RIGHT TO NAUDE STREET TO
12.8	FROM NEWCAST LEFT TO N11 RO	AD VOLKRUST ENTER TO VOLKF	EKER STREET, TURN LEFT	ET, TUR	KIRKLAND STREET AND TURN LEFT TO 31 ALLEN STREET, TURN RN LEFT TO SAREL CILLIERS STREET AND TURN RIGHT INTO TURN RIGHT TO LAINGSNEK STREET RETURNING USING THE SAME
12.9	2100F58203DW1	0057647 - NEWCASTLE TO SECUI	NDA		
	TURN LEFT TO J RIGHT TO DANP TO BOUMANN S	OIN N11 ROAD TO VOLKRUST EN IENAAR STREET ROAD R23 ENTE IREET R50 AND TURN RIGHT TO	ITER TO VOLKRUST WITH LA R TO STANDERTON WITH B ROAD R546 AND TURN RIGH	AINGSN OTHA S IT TO A	34 KIRKLAND STREET AND TURN LEFT TO 31 ALLEN STREET AND VEK STREET AND TURN LEFT TO JOUBERT STREET AND TURN STREET AND TURN RIGHT TO LOMBATH STREET AND TURN LEFT A LUTHULI STREET AND TURN LEFT TO SEOKODIBENG ENTER TO ROSSEAU RETURNING THE SAME ROUTE.
12.10	2100F58207B610	057659 - NEWCASTLE TO AMERS	SFOORT		
		DLKRUST ENTER VOLKRUST WIT			KIRKLAND STREET AND TURN LEFT TO 31 ALLEN STREET AND JOIN FOORT ENTER WITH SCHEDING STREET INTO APPROVED TAXI
12.11	FROM NEWCAST TO JOIN ROAD N STREET ROAD R	11 TO VOLKRUST TO ENTER VO	REKER STREET TURN LEFT LKRUST WITH LAINGSNEK S DTHA STREET TURN RIGHT	TREET	14 KIRKLAND STREET AND TURN LEFT 31 ALLEN STREET AND TURN AND TURN LEFT TO JOUBERT AND TURN RIGHT TO DANPIENAAR Y STREET ENTER TO APPROVED STRANDERTON TAXI RANK EXIT
12.12	2202BQ8203FF10	189337 - NEWCASTLE TO WITBA	NK		
	ENTER VOLKRUS		AMESFOORT N11 ENTER W	ITH SCI	O 34 KIRKLAND STREET AND TURN LEFT INTO 31 ALLENSTREET HEOING STREET TURN LEFT TO SYBRAND VAN NIE KERK STREET ETHAL ENTER WITH R545.
12.13	FROM MADADEN PASS MAGISTRA STATION KARBO	TE OFFICE PROCEED TO TURN I	OLESALE, TURN RIGHT BET RIGHT AT INGAGANE RIVER N11 AND TURN RIGHT INTC	PROCE	SECTION 5 AND SECTION 2 TURN RIGHT TO MAJUBA COLLEGE EED TO MATUKUZA ROBOT PROCEED STRAIGHT TO RAILWAY N STREET TO NEWCASTLE LEFT R34 RIGHT R103 RIGHT N3 RIGHT



		transport Department: Transport Province of KwaZulu-Natal		GAZETTE LGKZNG46-2023-FEB REGION: ALL
1)	Application Nun	nber: APP0150583	2)	Gazette Number: LGKZNG46-2023-FEB
3)	Applicant: BA M ID NO. 74060454 Association: MA		4)	Applicant Address: P.O BOX 852 VOLKRUST 2470
5)	Existing Licence ID NO. NOT APP	• Holder: NOT APPLICABLE ·LICABLE	6)	Existing Licence Holder Address: NOT APPLICABLE
7)	Type of applicat	ion: NEW OPERATING LICENCE	8)	Operating Licence Number: NOTAVAILABLE
9)	Vehicle Type: M	INIBUS	10)	1 X 15 (SEATED) + 0 (STANDING)
11)	Region: AMAJU	ЗА		
12.1	2100F51205S210	057657 - NEWCASTLE TO VEREENIGING		
	AND TURN LEFT ENTER THE GEN APPROVED VER	TO ROAD R34 TURN RIGHT TO R103 AND TURN L IGHERTZOG STREET TURN RIGHT WITH STADICIT EENIGING TAXI RANK AND RETURN USING THE S	EFT TO R51 AND T Y AND TURN LEF	TO 34 KIRKLAND STREET AND TURN LEFT TO 31 ALLEN STREET TURN RIGHT TO ROAD N3 AND TURN LEFT R54 TO VEREENIGING T TO UNION STREET AND TURN LEFT TO BEACON FIELD ENTER TO
12.2	2100F571005R10	057656 - NEWCASTLE TO FRANKFORT		
	AND TURN LEFT		EFT TO R34 ENTE	TO 34 KIRKLAND STREET AND TURN LEFT TO 31 ALLEN STREET R WITH BACK STREET FRANKFORT WITH RIGHT AND TURN RIGHT RN USING THE SAME ROUTE.
12.3	FROM NEWCAS			4 KIRKLAND STREET TURN LEFT TO 31 ALLEN STREET AND TURN JRN RIGHT WITH CILLERS STREET TO APPROVED VREDE TAXI
12.4				
12.5	2100F58100MX1	0057650 - NEWCASTLE TO WITBANK		
	FROM NEWCASTLE TAXI RANK EXIT WITH VOLTREKKER STREET AND TURN LEFT TO 34 KIRKLAND STREET AND TURN LEFT INTO 31 ALLEN STREET ENTER VOLKRUST WITH LAINGSNEK STREET TO AMESFOORT N11 ENTER WITH SCHEOING STREET TURN LEFT TO SYBRAND VAN NIE KERK STREET R39 TO MARGEZON ENTER WITH R39 TURN RIGHT TO R17 TURN LEFT TO R39 TO BETHAL ENTER WITH R545 CHURCH STREET TURN RIGHT WITH CLER STREET TURN LEFT WITH R545 TURN LEFT TO PROVINCIAL ROAD TO WITBANK ENTER WITH PROVINCIAL STREET TURN RIGHT TO VOLKTREKER STREET TURN LEFT TO EADIE STREET IN WITBANK TO APPROVED WITBANK TAXI RANK AND RETURN.			
12.6	2100F58201I410	057649 - NEWCASTLE TO PIET RETIET		
	AND TURN LEFT AMABOLA ENTE	VOLKRUST ROAD N11 ROAD TO VOLKRUST WITH R WITH R543 TO PIET RETIEF ENTER WITH KRUGE	I LAINGSNEK STR ER STREET AND T	TO R34 KIRKLAND STREET AND TURN LEFT TO 31 ALLEN STREET EET AND TURN RIGHT TO ROAD R543 TO WAKKERSTROOM TO URN WITH WEST END STREET AND TURN LEFT WITH BRAND IN PIET RETIEF AND RETURN USING THE SAME ROUTE.
12.7	FROM NEWCAS ENTER TO VOLM TO MARGEZON SCHWEPING ST	RUST WITH LAINGSNEK TO AMEEFOORT N11 ENT ENTER WITH R39 TURN RIGHT TO R17, TURN RIG	TER WITH SCHEPI HT TO R39 TO BE	O R34 KIRKLAND STREET AND TURN LEFT TO 31 ALLEN STREET NG STREET, TURN LEFT TO SYBRANDS VAN NIE KERK STREET R39 THAL TURN LEFT N17 ERMELO ROAD ENTER TO BETHAL HT TO CLER STREET TO APPROVED TAXI RANK TO BETHAL AND
12.8	2100F582026010	057648 - NEWCASTLE TO ERMELO		
	AND TURN LEFT ERMELO WITH H APPROVED ERM	TO JOIN N11 ROAD TO VOLKRUST ENTER TO VOI IRK STREET AND TURN RIGHT TO JOUBERT STRE IELO TAXI RANK AND RETURN USING THE SAME F	LKRUST WITH LAII EET AND TURN LE	TO 34 KIRKLAND STREET AND TURN LEFT TO 31 ALLEN STREET NGSNEK STREET AREMESFORT ENTER WITH N11 ROAD TO FT TO ENNIS STREET AND TURN RIGHT TO NAUDE STREET TO
12.9	FROM NEWCAS	AD VOLKRUST ENTER TO VOLKRUST WITH LAING	SNEK STREET, TU	KIRKLAND STREET AND TURN LEFT TO 31 ALLEN STREET, TURN RN LEFT TO SAREL CILLIERS STREET AND TURN RIGHT INTO FURN RIGHT TO LAINGSNEK STREET RETURNING USING THE SAME
12.10		0057647 - NEWCASTLE TO SECUNDA		
	TURN LEFT TO A RIGHT TO DANP TO BOUMANN S	OIN N11 ROAD TO VOLKRUST ENTER TO VOLKRU IENAAR STREET ROAD R23 ENTER TO STANDERT	IST WITH LAINGSN ON WITH BOTHA TURN RIGHT TO A	34 KIRKLAND STREET AND TURN LEFT TO 31 ALLEN STREET AND NEK STREET AND TURN LEFT TO JOUBERT STREET AND TURN STREET AND TURN RIGHT TO LOMBATH STREET AND TURN LEFT A LUTHULI STREET AND TURN LEFT TO SEOKODIBENG ENTER TO E ROSSEAU RETURNING THE SAME ROUTE.
12.11	FROM NEWCAS	OLKRUST ENTER VOLKRUST WITH LAINGSNEK ST		KIRKLAND STREET AND TURN LEFT TO 31 ALLEN STREET AND JOIN SFOORT ENTER WITH SCHEDING STREET INTO APPROVED TAXI
12.12	2202BQ8100JS1 FROM NEWCAS TO JOIN ROAD N STREET ROAD F	0057644 - NEWCASTLE TO STANDERTON TLE TAXI RANK EXIT WITH VOLKTREKER STREET I I11 TO VOLKRUST TO ENTER VOLKRUST WITH LA	INGSNEK STREET JRN RIGHT TO VR'	4 KIRKLAND STREET AND TURN LEFT 31 ALLEN STREET AND TURN AND TURN LEFT TO JOUBERT AND TURN RIGHT TO DANPIENAAR Y STREET ENTER TO APPROVED STRANDERTON TAXI RANK EXIT



		transport Department: Transport Province of KwaZulu-Natal		GAZETTE LGKZNG46-2023-FEB REGION: ALL
1) 3)	Applicant: BA N ID NO. 74060454		2) 4)	Gazette Number: LGKZNG46-2023-FEB Applicant Address: P.O BOX 852 VOLKRUST 2470
5)	Existing Licence ID NO. NOT APP	e Holder: NOT APPLICABLE PLICABLE	6)	Existing Licence Holder Address: NOT APPLICABLE
7)	Type of applicat	ion: NEW OPERATING LICENCE	8)	Operating Licence Number: NOTAVAILABLE
9)	Vehicle Type: M		10)	1 X 15 (SEATED) + 0 (STANDING)
11)	Region: AMAJU	BA		
12.1	2100F51205S210	057657 - NEWCASTLE TO VEREENIGING		
	AND TURN LEFT ENTER THE GET	TO ROAD R34 TURN RIGHT TO R103 AND TURN LEF	FT TO R51 AND T AND TURN LEF	TO 34 KIRKLAND STREET AND TURN LEFT TO 31 ALLEN STREET TURN RIGHT TO ROAD N3 AND TURN LEFT R54 TO VEREENIGING T TO UNION STREET AND TURN LEFT TO BEACON FIELD ENTER TO
12.2		0057656 - NEWCASTLE TO FRANKFORT		
	AND TURN LEFT		FT TO R34 ENTE	TO 34 KIRKLAND STREET AND TURN LEFT TO 31 ALLEN STREET R WITH BACK STREET FRANKFORT WITH RIGHT AND TURN RIGHT RN USING THE SAME ROUTE.
12.3	FROM NEWCAS LEFT TO VREDE	1057655 - NEWCASTLE TO VREDE TLE TAXI RANK EXIT WITH VOLKTREKKER STREET 1 AND TURN RIGHT TO R543 TURN LEFT WITH KERK JRN USING THE SAME ROUTE.	TURN LEFT TO 3 STREET AND TU	4 KIRKLAND STREET TURN LEFT TO 31 ALLEN STREET AND TURN JRN RIGHT WITH CILLERS STREET TO APPROVED VREDE TAXI
12.4	2100F57207DR10057654 - NEWCASTLE TO MEMELSDORP FROM NEWCASTLE TAXI RANK EXIT VOLTREKKER STREET TURN LEFT TO 34 KIRK STREET TURN LEFT TO31 ALLEN STREET AND TURN LEFT TO ROAD R34 TO MEMEL TURN RIGHT WITH EELIFEES STREET TO APPROVED MEMELSDORP TAXI RANK AND RETURN USING THE SAME ROUTE.			
12.5	2100F58100MX1	0057650 - NEWCASTLE TO WITBANK		
	FROM NEWCASTLE TAXI RANK EXIT WITH VOLTREKKER STREET AND TURN LEFT TO 34 KIRKLAND STREET AND TURN LEFT INTO 31 ALLEN STREET ENTER VOLKRUST WITH LAINGSNEK STREET TO AMESFOORT N11 ENTER WITH SCHEOING STREET TURN LEFT TO SYBRAND VAN NIE KERK STREET R39 TO MARGEZON ENTER WITH R39 TURN RIGHT TO R17 TURN LEFT TO R39 TO BETHAL ENTER WITH R545 CHURCH STREET TURN RIGHT WITH CLER STREET TURN LEFT WITH R545 TURN LEFT TO PROVINCIAL ROAD TO WITBANK ENTER WITH PROVINCIAL STREET TURN RIGHT TO VOLKTREKER STREET TURN LEFT TO EADIE STREET IN WITBANK TO APPROVED WITBANK TAXI RANK AND RETURN.			
12.6	FROM NEWCAS STRAIGHT. TUR STRAIGHT TO C PROCEED STRA	N LEFT AT KIRKLAND STREET, TURN LEFT INTO ALL HARLESTOWN ENTER LANGS NEL STREET AT VOLK	EN STREET PRO RUST PROCEEL G R543 ENTER V	REKKER STREET, TURN LEFT INTO ALLEN STREET PROCEED DCEED STRAIGHT, TURN LEFT NEAR RTI OFFICE ROAD PROCEED D STRAIGHT, TURN RIGHT AT DE KOCK STREET INTO R543, AN REBECK STREET AT WAKKERSTROOM, TURN LEFT AT KRUGER STRAIGHT VIA DUIKERS DORP (MABLOLA)
12.7	FROM NEWCAS ENTER TO VOLP TO MARGEZON SCHWEPING ST	RUST WITH LAINGSNEK TO AMEEFOORT N11 ENTE ENTER WITH R39 TURN RIGHT TO R17, TURN RIGH	R WITH SCHEPI T TO R39 TO BE	O R34 KIRKLAND STREET AND TURN LEFT TO 31 ALLEN STREET NG STREET, TURN LEFT TO SYBRANDS VAN NIE KERK STREET R39 THAL TURN LEFT N17 ERMELO ROAD ENTER TO BETHAL HT TO CLER STREET TO APPROVED TAXI RANK TO BETHAL AND
12.8	2100F582026010	057648 - NEWCASTLE TO ERMELO		
	AND TURN LEFT ERMELO WITH H APPROVED ERM	TO JOIN N11 ROAD TO VOLKRUST ENTER TO VOLK IRK STREET AND TURN RIGHT TO JOUBERT STREE IELO TAXI RANK AND RETURN USING THE SAME RC	RUST WITH LAI	TO 34 KIRKLAND STREET AND TURN LEFT TO 31 ALLEN STREET NGSNEK STREET AREMESFORT ENTER WITH N11 ROAD TO FT TO ENNIS STREET AND TURN RIGHT TO NAUDE STREET TO
12.9	FROM NEWCAS LEFT TO N11 RC	AD VOLKRUST ENTER TO VOLKRUST WITH LAINGN	IEK STREET, TUI	KIRKLAND STREET AND TURN LEFT TO 31 ALLEN STREET, TURN RN LEFT TO SAREL CILLIERS STREET AND TURN RIGHT INTO FURN RIGHT TO LAINGSNEK STREET RETURNING USING THE SAME
12.10		0057647 - NEWCASTLE TO SECUNDA		
	TURN LEFT TO A RIGHT TO DANF TO BOUMANN S	IOIN N11 ROAD TO VOLKRUST ENTER TO VOLKRUS IENAAR STREET ROAD R23 ENTER TO STANDERTO	T WITH LAINGSN N WITH BOTHA URN RIGHT TO A	34 KIRKLAND STREET AND TURN LEFT TO 31 ALLEN STREET AND VEK STREET AND TURN LEFT TO JOUBERT STREET AND TURN STREET AND TURN RIGHT TO LOMBATH STREET AND TURN LEFT A LUTHULI STREET AND TURN LEFT TO SEOKODIBENG ENTER TO E ROSSEAU RETURNING THE SAME ROUTE.
12.11	FROM NEWCAS	OLKRUST ENTER VOLKRUST WITH LAINGSNEK STR		KIRKLAND STREET AND TURN LEFT TO 31 ALLEN STREET AND JOIN FOORT ENTER WITH SCHEDING STREET INTO APPROVED TAXI
12.12	2202BQ8100JS1 FROM NEWCAS TO JOIN ROAD I STREET ROAD F	0057644 - NEWCASTLE TO STANDERTON TLE TAXI RANK EXIT WITH VOLKTREKER STREET TU 111 TO VOLKRUST TO ENTER VOLKRUST WITH LAIN	IGSNEK STREET	4 KIRKLAND STREET AND TURN LEFT 31 ALLEN STREET AND TURN AND TURN LEFT TO JOUBERT AND TURN RIGHT TO DANPIENAAR Y STREET ENTER TO APPROVED STRANDERTON TAXI RANK EXIT



		transport Department: Transport Province of KwaZulu-Natal		GAZETTE LGKZNG46-2023-FEB REGION: ALL
				Gazette Number: LGKZNG46-2023-FEB
1) 3)	Applicant: SR Z ID NO. 83072253		2) 4)	Gazette Number: LGK2NG46-2023-FEB Applicant Address: P.O BOX 582 VOLKRUST 2470
5)	Existing Licence ID NO. NOT APP	e Holder: NOT APPLICABLE PLICABLE	6)	Existing Licence Holder Address: NOT APPLICABLE
7)	Type of applicat	ion: NEW OPERATING LICENCE	8)	Operating Licence Number: NOTAVAILABLE
9)	Vehicle Type: M		10)	1 X 15 (SEATED) + 0 (STANDING)
11)	Region: AMAJU	BA		
12.1	2100F51205S210	057657 - NEWCASTLE TO VEREENIGING		
	AND TURN LEFT ENTER THE GET	TO ROAD R34 TURN RIGHT TO R103 AND TURN LEF	FT TO R51 AND T AND TURN LEF	TO 34 KIRKLAND STREET AND TURN LEFT TO 31 ALLEN STREET TURN RIGHT TO ROAD N3 AND TURN LEFT R54 TO VEREENIGING T TO UNION STREET AND TURN LEFT TO BEACON FIELD ENTER TO
12.2	2100F571005R10	057656 - NEWCASTLE TO FRANKFORT		
	AND TURN LEFT		FT TO R34 ENTE	TO 34 KIRKLAND STREET AND TURN LEFT TO 31 ALLEN STREET R WITH BACK STREET FRANKFORT WITH RIGHT AND TURN RIGHT RN USING THE SAME ROUTE.
12.3	FROM NEWCAS LEFT TO VREDE	1057655 - NEWCASTLE TO VREDE TLE TAXI RANK EXIT WITH VOLKTREKKER STREET 1 AND TURN RIGHT TO R543 TURN LEFT WITH KERK JRN USING THE SAME ROUTE.	TURN LEFT TO 3 STREET AND TU	4 KIRKLAND STREET TURN LEFT TO 31 ALLEN STREET AND TURN JRN RIGHT WITH CILLERS STREET TO APPROVED VREDE TAXI
12.4	2100F57207DR10057654 - NEWCASTLE TO MEMELSDORP FROM NEWCASTLE TAXI RANK EXIT VOLTREKKER STREET TURN LEFT TO 34 KIRK STREET TURN LEFT TO31 ALLEN STREET AND TURN LEFT TO ROAD R34 TO MEMEL TURN RIGHT WITH EELIFEES STREET TO APPROVED MEMELSDORP TAXI RANK AND RETURN USING THE SAME ROUTE.			
12.5	2100F58100MX1	0057650 - NEWCASTLE TO WITBANK		
	FROM NEWCASTLE TAXI RANK EXIT WITH VOLTREKKER STREET AND TURN LEFT TO 34 KIRKLAND STREET AND TURN LEFT INTO 31 ALLEN STREET ENTER VOLKRUST WITH LAINGSNEK STREET TO AMESFOORT N11 ENTER WITH SCHEOING STREET TURN LEFT TO SYBRAND VAN NIE KERK STREET R39 TO MARGEZON ENTER WITH R39 TURN RIGHT TO R17 TURN LEFT TO R39 TO BETHAL ENTER WITH R545 CHURCH STREET TURN RIGHT WITH CLER STREET TURN LEFT WITH R545 TURN LEFT TO PROVINCIAL ROAD TO WITBANK ENTER WITH PROVINCIAL STREET TURN RIGHT TO VOLKTREKER STREET TURN LEFT TO EADIE STREET IN WITBANK TO APPROVED WITBANK TAXI RANK AND RETURN.			
12.6	FROM NEWCAS STRAIGHT. TUR STRAIGHT TO C PROCEED STRA	N LEFT AT KIRKLAND STREET, TURN LEFT INTO ALL HARLESTOWN ENTER LANGS NEL STREET AT VOLK	EN STREET PRO RUST PROCEEL G R543 ENTER V	REKKER STREET, TURN LEFT INTO ALLEN STREET PROCEED DCEED STRAIGHT, TURN LEFT NEAR RTI OFFICE ROAD PROCEED D STRAIGHT, TURN RIGHT AT DE KOCK STREET INTO R543, AN REBECK STREET AT WAKKERSTROOM, TURN LEFT AT KRUGER STRAIGHT VIA DUIKERS DORP (MABLOLA)
12.7	FROM NEWCAS ENTER TO VOLP TO MARGEZON SCHWEPING ST	RUST WITH LAINGSNEK TO AMEEFOORT N11 ENTE ENTER WITH R39 TURN RIGHT TO R17, TURN RIGH	R WITH SCHEPI T TO R39 TO BE	O R34 KIRKLAND STREET AND TURN LEFT TO 31 ALLEN STREET NG STREET, TURN LEFT TO SYBRANDS VAN NIE KERK STREET R39 THAL TURN LEFT N17 ERMELO ROAD ENTER TO BETHAL HT TO CLER STREET TO APPROVED TAXI RANK TO BETHAL AND
12.8	2100F582026010	057648 - NEWCASTLE TO ERMELO		
	AND TURN LEFT ERMELO WITH P	TO JOIN N11 ROAD TO VOLKRUST ENTER TO VOLK	RUST WITH LAI	TO 34 KIRKLAND STREET AND TURN LEFT TO 31 ALLEN STREET NGSNEK STREET AREMESFORT ENTER WITH N11 ROAD TO FT TO ENNIS STREET AND TURN RIGHT TO NAUDE STREET TO
12.9	FROM NEWCAS LEFT TO N11 RC	AD VOLKRUST ENTER TO VOLKRUST WITH LAINGN	IEK STREET, TUI	KIRKLAND STREET AND TURN LEFT TO 31 ALLEN STREET, TURN RN LEFT TO SAREL CILLIERS STREET AND TURN RIGHT INTO FURN RIGHT TO LAINGSNEK STREET RETURNING USING THE SAME
12.10		0057647 - NEWCASTLE TO SECUNDA		
	TURN LEFT TO A RIGHT TO DANF TO BOUMANN S	IOIN N11 ROAD TO VOLKRUST ENTER TO VOLKRUS IENAAR STREET ROAD R23 ENTER TO STANDERTO	T WITH LAINGSN N WITH BOTHA URN RIGHT TO A	34 KIRKLAND STREET AND TURN LEFT TO 31 ALLEN STREET AND NEK STREET AND TURN LEFT TO JOUBERT STREET AND TURN STREET AND TURN RIGHT TO LOMBATH STREET AND TURN LEFT A LUTHULI STREET AND TURN LEFT TO SEOKODIBENG ENTER TO E ROSSEAU RETURNING THE SAME ROUTE.
12.11	FROM NEWCAS	OLKRUST ENTER VOLKRUST WITH LAINGSNEK STR		KIRKLAND STREET AND TURN LEFT TO 31 ALLEN STREET AND JOIN FOORT ENTER WITH SCHEDING STREET INTO APPROVED TAXI
12.12	2202BQ8100JS1 FROM NEWCAS TO JOIN ROAD I STREET ROAD F	0057644 - NEWCASTLE TO STANDERTON TLE TAXI RANK EXIT WITH VOLKTREKER STREET TU 111 TO VOLKRUST TO ENTER VOLKRUST WITH LAIN	IGSNEK STREET	4 KIRKLAND STREET AND TURN LEFT 31 ALLEN STREET AND TURN AND TURN LEFT TO JOUBERT AND TURN RIGHT TO DANPIENAAR Y STREET ENTER TO APPROVED STRANDERTON TAXI RANK EXIT

		transport Department: Transport Province of KwaZulu-Natal	GAZETTE LGKZNG46-2023-FEB REGION: ALL
12.13	2202BQ8203FF1	0189337 - NEWCASTLE TO WITBANK	
	ENTER VOLKRU		AND TURN LEFT TO 34 KIRKLAND STREET AND TURN LEFT INTO 31 ALLENSTREET 1 ENTER WITH SCHEOING STREET TURN LEFT TO SYBRAND VAN NIE KERK STREET LEFT TO R39 TO BETHAL ENTER WITH R545.
12.14	2202BR1205D010057666 - MADADENI TO GERMISTON FROM MADADENI CHECKERS LEFT TO BEER WHOLESALE, TURN RIGHT BETWEEN SECTION 5 AND SECTION 2 TURN RIGHT TO MAJUBA COLLEGE PASS MAGISTRATE OFFICE PROCEED TO TURN RIGHT AT INGAGANE RIVER PROCEED TO MATUKUZA ROBOT PROCEED STRAIGHT TO RAILWAY STATION KARBOCHEM, TURN LEFT ENTER ROAD N11 AND TURN RIGHT INTO ALLEN STREET TO NEWCASTLE LEFT R34 RIGHT R103 RIGHT N3 RIGHT M2 NORTH LEFT TO RAILWAY STREET GERMISTON TAXI RANK AND RETURN.		
12.15	FROM NEWCAS		RN LEFT 34 KIRKLAND STREET AND TURN LEFT TO 31 ALLEN STREET AND TURN AD R722 AND TURN RIGHT R N5 AND TURN RIGHT TO MAPOI STREET AND LEFT TO

		transport Department: Transport		GAZETTE LGKZNG46-2023-FEB REGION: ALL		
	State	Province of KwaZulu-Natal		REGION: ALL		
1) 3)	Applicant: BJ Z ID NO. 5208185 Association: GF		2) 4)	Gazette Number: LGKZNG46-2023-FEB Applicant Address: P O BOX 2388 ELANDSKOP PIETERMARITZBURG 3201 Existing Licence Holder Address:		
5)	ID NO. NOT APP		6)	NOT APPLICABLE		
7) 9) 11)	Type of applica Vehicle Type: M Region: UMGUN		8) 10)	Operating Licence Number: LGKZN0403001236 1 X 9-16 (SEATED) + 0 (STANDING)		
12.1	22069M22068T0	0049291 - GRANGE / WESTGATE TO CITY TERMINAL - F	PMB			
	JEFFRIES ROAD), LEFT INTO WHITE ROAD, RIGHT INTO TRELAWNEY R	ROAD, LEFT INT	GHT INTO JORDAN ROAD, RIGHT INTO CORBETT, LEFT INTO IO RICHMOND ROAD, INTO ALEXANDRA ROAD, LEFT INTO O RETIEF STREET, LEFT INTO CHURCH STREET, LEFT INTO OLD		
		MINUS INTO CEMMERICIAL ROAD, RIGHT INTO LOOP : HMOND ROAD, RIGHT INTO TRELAWNEY ROAD, RIGH		INTO WEST STREET, INTO COLLEGE, RIGHT INTO ALEXANDRA ROAD TO GRANGE TERMINUS.		
12.2	22069M22068T0	0049293 - GRANGE TERMINUS TO CITY TERMINUS (PM	IB) VIA CAMPS	DRIFT		
	INTO PENTRITO	H ROAD, LEFT INTO CAMPS DRIFT ROAD, LEFT INTO E	BARNSLEY RET	LEFT INTO HARTFORD ROAD, RIGHT INTO SLANGSPRUIT ROAD, 'URN TO CAMPS DRIFT, RIGHT INTO EDENDALE ROAD, RIGHT INTO T, LEFT INTO BOSHOFF STREET, RIGHT INTO CHURCH STREET,		
	BARNSLEY ROA ROAD TO TERM TO WHITE ROAL BARNSLEY RET	D, RETURN TO CAMPS DRIFT ROAD, RIGHT INTO PEN INUS AT WHITE / TURNBULL ROAD,), LEFT INTO HARTFORD ROAD, RIGHT INTO SLANGSF URN TO CAMPS DRIFT, RIGHT INTO EDENDALE ROAD,	TRITCH ROAD PRUIT ROAD, IN , RIGHT INTO L	INTO EDENDALE, LEFT INTO CAMPS DRIFT ROAD, RIGHT INTO INTO SLANGSPRUIT, LEFT INTO HARTFORD, RIGHT INTO WHITE ITO PENTRITCH ROAD, LEFT INTO CAMPS DRIFT ROAD, LEFT INTO ONGMARKET STREET, LEFT TO RITIEF STREET, LEFT INTO T, LEFT INTO OLD MARKET ROAD TO CITY TERMINUS.		
	BARNSLEY ROA			INTO EDENDALE, LEFT INTO CAMPS DRIFT ROAD, RIGHT INTO INTO SLANGSPRUIT, LEFT INTO HARTFORD, RIGHT INTO WHITE		
12.3	22068O22068T0	0049294 - NAPIERVILLE TO CITY TERMINUS PMB (VIA E	EDENDALE RO	AD)		
	ARUM ROAD, RI	GHT INTO ROY CAMPBELL DR, RIGHT INTO EUGENE N NDALE ROAD, RIGHT INTO LONGMARKET STREET, LEF	ARAIS ROAD,	Y CAMPBELL DR, LEFT INTO LANGENHOVEN ROAD, RIGHT INTO RIGHT INTO SHERWOOD ROAD, RIGHT INTO DEVONSHIRE ROAD, F STREET, LEFT INTO CHURCH STREET, LEFT INTO OLD MARKET		
		MINUS INTO COMMERCIAL ROAD, RIGHT INTO LOOP 5 MINUS AT NEW PRISON PMB.	STREET, LEFT	INTO EDENDALE ROAD, RIGHT INTO DEVONSHIRE, INTO EUGENE		
12.4		0052173 - NAPIERVILLE TO CITY TERMINUS (VIA MAYO	DR'S WALK).			
	INBOUND ROUTE: FROM TERMINUS AT NEW PRISON PMB INTO EUGENE MARAIS ROAD, LEFT INTO ROY CAMPBELL DR, LEFT INTO LANGENHOVEN ROAD, RIGHT INTO ARUM ROAD LEFT INTO ROY CAMPBELL DR, LEFT INTO NEVILLE ROAD, RIGHT INTO NIENABER ROAD, LEFT INTO NEVILLE ROAD, LEFT INTO GARDENS ROAD, RIGHT INTO BEVERLEY ROAD, RIGHT INTO LAFFAN ROAD, LEFT INTO NEVILLE ROAD, RIGHT INTO MAYOR'S WALK, INTO BERG STREET, RIGHT INTO RETIEF STREET, RIGHT INTO PIETERMARITZ STREET, LEFT INTO BOSHOFF, RIGHT INTO CHURCH STREET, LEFT INTO MARKET TO CITY TERMINUS.					
	OUTBOUND RO	JTE:				
12.5	EUGENE MARA	MINUS INTO COMMERCIAL ROAD, RIGHT INTO LOOP 5 S ROAD TO TERMINUS AT NEW PRISON PMB. 0052174 - 5. SLANGSPRUIT TO CITY TERMINUS (PMB).		NTO EDENDALE ROAD, RIGHT INTO DEVONSHIRE ROAD, INTO		
	ROAD, INTO WH	ITE ROAD, TO GRANGE SCHOOL, RETURN TO TURNB	ULL ROAD, RIG DENDALE, RIG	IGSPRUIT ROAD, INTO BAKEWELL ROAD, LEFT INTO TURNBULL HT INTO BAKEWELL ROAD, RIGHT INTO SLANGSPRUIT ROAD, HT INTO LONGMARKET STREET, LEFT INTO RETIEF STREET, LEFT		
	DRIFT ROAD, RI		D, LEFT INTO E	OOP STREET, LEFT INTO EDENDALE ROAD, LEFT INTO CAMPS BAKEWELL, INTO TURNBULL ROAD, INTO WHITE ROAD, TO UIT ROAD TO TERMINUS AT MATHUNGA ROAD.		
12.6	22069M22069M0	0052175 - 6. RICHMOND CREST TO CITY TERMINUS (P	MB).			
				ALEXANDRA ROAD, LEFT INTO COLLEGE ROAD, INTO WEST HURCH STREET, LEFT INTO OLD MARKET ROAD TO CITY		
	OUTBOUND ROUTE: FROM CITY TERMINUS INTO COMMERCIAL ROAD, RIGHT INTO LOOP STREET LEFT INTO WEST STREET, INTO COLLEGE ROAD, RIGHT INTO ALEXANDRA ROAD, INTO RICHMOND ROAD TO CORNER MURRAY ROAD AND RETURN TO SOUTHGATE SHOPPING CENTRE / RICHMOND ROAD TERMINUS.					

		transport Department: Transport Province of KwaZulu-Natal	GAZETTE LGKZNG46-2023-FEB REGION: ALL
12.7	22068T22068T00	136928 - 7. FRANCE/NANAZANE/MPUMELELO.	
	ROUTE: WHITE, UNNAMED (MPL	TURNBULL, BAKEWELL, SIKHUMBUSO NGWE	KPR0160) TO CITY TERMINAL-TAXI SERVICE (KPC0003). IYA (SLANGSPRUIT),UNNAMED ROAD (NANAZANE AREA),CORBETT, JORDAAN, CHMONDJFOXHILL, RETURN REGGIE HADEBE(RICHMOND),ALEXANDRA, COLLEGE, Z, BOSHOFF, CHURCH, OLD MARKET.
	ROOUTE: CHIE RETURN REGGI	EF ALBERT LUTHULI(COMMERCIAL), JABÙ NDL	003) TO GRANGE TERMINUS-OFF WHITE TURNBULL (KPR0160) DVU(LOOP),WEST, COLLEGE, ALEXANDRA, REGGIE HADEBE(RICHMOND), FOXHILL, OADS(FRANCE AREA)ROUTE9C ROUTE 7RETURN ROUTE 9C,UNNAMDE ROAD BAKEWELL, TURNBULL WHITE.
	ALTERNATE RO	UTINGS.	
	JORDAAN, UNN HADEBE(RICHM	AMED ROADS(MPUMELELO AREA, ROUTE 9C,	KHUMBUZO NGWENYA(SLANGSPRUIT),UNNAMED ROAD (NANAZANE AREA),CORBETT, ROUTE 7 RETURN ROUTE 9C,UNNAMED ROADS(FRANCE AREA),ROUTE 9C REGGIE IMOND) ALEXANDRA, ALAN PATON (DURBAN),LANGALIBALELE(LONGMARKET) RETIEF,
	(RICHMOND),RC		AN)ALEXANDRA, REGGIE HADEBE(RICHMOND), FOXHILL, RETURN REGGIE HADEBE DUTE 9C,ROUTE 7,RETURNROUTE 9C, UNNAMED ROADS(MPUMELELO JRNBULL, WHITE.
	RESTRICTIONS NONE. SPECIAL CONDI NONE DISPUTES AGAI NONE.	TIONS NST GRANGE &WESTGATE TAXI ASSOCIATIO	1

		transport Department: Transport		GAZETTE LGKZNG46-2023-FEB	
		Province of KwaZulu-Natal		REGION: ALL	
1)	Application Nur	nber: APP0150589	2)	Gazette Number: LGKZNG46-2023-FEB	
3)	Applicant: TW C ID NO. 55050954 Association: UN		4)	Applicant Address: HOUSE 1097 SECTION V UMLAZI	
5)	Existing Licence ID NO. NOT APP	e Holder: NOT APPLICABLE PLICABLE	6)	4066 Existing Licence Holder Address: NOT APPLICABLE	
7)	Type of applicat	tion: NEW OPERATING LICENCE	8)	Operating Licence Number: LGKZN1203001145	
9)	Vehicle Type: M		10)	1 X 9-16 (SEATED) + 0 (STANDING)	
11)	Region: NINGIZ				
12.1	1 2202/R2001A900048880 - UMLAZI - UMLAZI TAXI RANK FROM APPROVED TAXI RANK UMLAZI STATION NORTH SIDE ALONG SOKESIMBONE ROAD, TURN LEFT INTO KING DINGANE LEFT INTO SIBUSISO MDAKANE ROAD BECOMING ROAD R1902, PICK AND 'DROP, TURN LEFT INTO PRINCE MCWAYIZENI AND TURN LEFT INTO ISIPINGO OLD MAIN ROAD LEFT TO APPROVED TAXI RANK AT ALEXANDRA ROAD, LEFT INTO CHURCH LANE, TURN RIGHT INTO NWABI ROAD BACK TO ISIPINGO OLD MAIN ROAD AND PROCEED TO UMLAZI TAXI RANK ALONG THE SAME ROUTE IN REVERSE.				
12.2	SUCH PURPOSE ASSOCIATION S IS NOT PERMIT HAVING ENTERI THE PICKING UF THE BOARD.5. A OCCUPY THE R	532. NO PICK UP OF PASSENGERS WILL BE EFFECTED II SAVE PASSENGERS WHO ARE BEING CONVEYED DIRECT TED WITHOUT THE WRITTEN PERMISSION OF THE LAND ED INTO AN AGREEMENT WITH OTHER OPERATORS ON P OR SETTING DOWN OF PASSENGERS ON SUCH ROUTI AT RANKS, WHETHER ON STREET OR OFF STREET, ONL'	N AREAS W TLY TO THE LORD, A CC A COMMON E IS NOT PE Y THE TAXIS PICKING U	D DROPPED OFF IN AREAS DESIGNATED BY THE MUNICIPALITY FOR HICH DO NOT FALL UNDER THE JURISDICTION OF THE STARTING POINT3. ENTRY OR RANKING ON PRIVATE PROPERTY DPY OF WHICH MUST BE SUPPLIED TO THE BOARD.4. WITHOUT I ROUTE AS CONTEMPLATED SECTION 88(2)(B) OF ACT 22 OF 2000, ERMITTED. A COPY OF SUCH AGREEMENT MUST BE SUPPLIED TO S THAT CAN BE ACCOMMODATED IN THE DEMARCATED AREA MAY P OR SETTING DOWN DOWN OF PASSENGERS PERMITTED ON	
12.3	FROM APPROVE KING DINGANE, MSHIYENI MEM WARWICK AVEN STREET, RIGHT PROCEED TO Q OR FROM QUEEN S	LEFT INTO SIBUSISO MDAKANE ROAD R1902 PICK N' D ORIAL HOSPITAL, BACK TO MANGOSUTHU HIGHWAY, LE UUE, TURN RIGHT TO WEST STREET DROP PASSENGER. INTO SHEPSTONE STREET, LEFT INTO PINE STREET, RI UEEN STREET RANK.	ROP LEFT IN FT INTO R1 S ALONG W IGHT INTO F	ROAD LEFT INTO KING DINGANE BORABORA TURN AROUND TO VTO MANGOSUTHU HIGH WAY PICK 'N DROP LEFT INTO PRINCE 02, RIGHT INTO M4, LEFT INTO MOORE ROAD RIGHT INTO EST STREET RIGHT INTO POINT ROAD RIGHT INTO FISHER FIELD STREET, LEFT INTO QUEEN STREET TAXI RANK AND ET, LEFT INTO MARKET ROAD, INTO THE SERVICE ROAD BEHIND	
	RETURN FROM QUEEN S	TREET TAXI RANK, RIGHT INTO RUSSELL STREET, LEFT	INTO LEOP	OLD STREET, LEFT INTO MARKET ROAD, INTO WILLIAMS ROAD,	
	FROM WARWIC	K AVENUE TAXI RANK, LEFT INTO WEST STREET, RIGHT	INTO WILLI ARD ROUTE	CEED TO UMLAZI ALONG THE FORWARD ROUTE IN REVERSE. AMS ROAD, LEFT INTO MOORE ROAD, INTO INKOSI ALBERT IN REVERSE NB:NO PICKING UP OF PASSENGERS IN THE CBD ON	
12.4	FROM APPROVE BACK INTO KING TURN LEFT INTO	G DINGANE LEFT INTO SIBUSISO MDAKANE ROAD BECO	ONE RÒAD MING ROAD OAD, TURN	TURN LÉFT KING DINGANE, BORABORA ROAD TURN AROUND) R1902 PICK 'N DROP, TURN LEFT INTO PRINCE MCWAHYENZI AND RIGHT INTO R102 TURN LEFT INTO PROSPECTION INDUSTRIAL	
12.5	2202IR2395FB00	0048882 - UMLAZI - SWANFIELD ROAD (ASHLEY).			
	DINGANE LEFT MSHIYENI MEMO TURN LEFT INTO	SIBUSISO MDAKANE ROAD BECOMING ROAD R1902 PIC ORIAL HOSPITAL TURN LEFT TO R102 UMBILO ROAD, BE O M13 AND TURN LEFT INTO RICHMOND ROAD, TURN RI AA ROAD TO APPROVED TAXI STOP IN SWANFIELD ROAI	K 'N DROP T REA ROAD GHT INTO A	LEFT KING DINGANE BORABORA TURN AROUND BACK TO KING TURN LEFT MANGOSUTHU HIGHWAY PICK 'N DROP PRINCE AND PROCEED INTO AND ALONG THE WESTERN FREEWAY (N3) LEXANDRA ROAD, CLARK ROAD RIGHT INTO MOSS ROAD RIGHT D, AND RETURN ALONG THE SAME ROUTE TO UMLAZI NORTH TAXI	

		transport		GAZETTE
2		Department:		LGKZNG46-2023-FEB
4		Transport		REGION: ALL
	AUKUNE SUUL	Province of KwaZulu-Natal		
1)		nber: APP0150590	2)	Gazette Number: LGKZNG46-2023-FEB
3)	Applicant: BJ Z ID NO. 5208185	711086	4)	Applicant Address: P O BOX2388
	Association: G	RANGE AND WESTGATE TAXI ASSOCIATION		ELANDSKOP PIETERMARITZBURG 3201
5)	Existing Licence ID NO. NOT API	e Holder: NOT APPLICABLE PLICABLE	6)	Existing Licence Holder Address: NOT APPLICABLE
7)		tion: NEW OPERATING LICENCE	8)	Operating Licence Number: LGKZN0403001209
9) 11)	Vehicle Type: M Region: UMGUI		10)	1 X 9-16 (SEATED) + 0 (STANDING)
11) 12.1		0049291 - GRANGE / WESTGATE TO CITY TERMINAL - PM	B	
				IGHT INTO JORDAN ROAD, RIGHT INTO CORBETT, LEFT INTO
	JEFFRIES ROAD), LEFT INTO WHITE ROAD, RIGHT INTO TRELAWNEY RO/	AD, LEFT IN	TO RICHMOND ROAD, INTO ALEXANDRA ROAD, LEFT INTO TO RETIEF STREET, LEFT INTO CHURCH STREET, LEFT INTO OLD
	ROAD, INTO RIC	CHMOND ROAD, RIGHT INTO TRELAWNEY ROAD, RIGHT I	NTO WHITE	
12.2	22069M22068T0	0049293 - GRANGE TERMINUS TO CITY TERMINUS (PMB)	VIA CAMPS	S DRIFT
	INTO PENTRITO	H ROAD, LEFT INTO CAMPS DRIFT ROAD, LEFT INTO BAF	RNSLEY RE	LEFT INTO HARTFORD ROAD, RIGHT INTO SLANGSPRUIT ROAD, TURN TO CAMPS DRIFT, RIGHT INTO EDENDALE ROAD, RIGHT INTO ET, LEFT INTO BOSHOFF STREET, RIGHT INTO CHURCH STREET,
	BARNSLEY ROA ROAD TO TERM TO WHITE ROA	\D, RETURN TO CAMPS DRIFT ROAD, RIGHT INTO PENTR IINUS AT WHITE / TURNBULL ROAD. D, LEFT INTO HARTFORD ROAD, RIGHT INTO SLANGSPRI	UITCH ROAD	INTO EDENDALE, LEFT INTO CAMPS DRIFT ROAD, RIGHT INTO INTO SLANGSPRUIT, LEFT INTO HARTFORD, RIGHT INTO WHITE NTO PENTRITCH ROAD, LEFT INTO CAMPS DRIFT ROAD, LEFT INTO LONGMARKET STREET, LEFT TO RITIEF STREET, LEFT INTO
	PIETERMARITZ	STREET, LEFT INTO BOSHOFF STREET, RIGHT INTO CHU	JRCH STRE	
	BARNSLEY ROA ROAD TO TERM	AD, RETURN TO CAMPS DRIFT ROAD, RIGHT INTO PENTR IINUS AT WHITE / TURNBULL ROAD.	ITCH ROAD	INTO SLANGSPRUIT, LEFT INTO HARTFORD, RIGHT INTO WHITE
12.3		0049294 - NAPIERVILLE TO CITY TERMINUS PMB (VIA EDE		
	ARUM ROAD, R	IGHT INTO ROY CAMPBELL DR, RIGHT INTO EUGENE MAI NDALE ROAD, RIGHT INTO LONGMARKET STREET, LEFT	RAIS ROAD,	DY CAMPBELL DR, LEFT INTO LANGENHOVEN ROAD, RIGHT INTO RIGHT INTO SHERWOOD ROAD, RIGHT INTO DEVONSHIRE ROAD, F STREET, LEFT INTO CHURCH STREET, LEFT INTO OLD MARKET
		RMINUS INTO COMMERCIAL ROAD, RIGHT INTO LOOP STR RMINUS AT NEW PRISON PMB.	REET, LEFT	INTO EDENDALE ROAD, RIGHT INTO DEVONSHIRE, INTO EUGENE
12.4	22068T22068T0	0136928 - 7. FRANCE/NANAZANE/MPUMELELO.		
	ROUTE: WHITE, UNNAMED (MPU		GSPRUIT), L FOXHILL, R	JNNAMED ROAD (NANAŻANE AREA),CORBETT, JORDAAN, ETURN REGGIE HADEBE(RICHMOND),ALEXANDRA, COLLEGE,
	ROOUTE: CHI RETURN REGG),WEST, CC ANCE AREA	DLEGE, ALEXANDRA, REGGIE HADEBE(RICHMOND), FOXHILL,)ROUTE9C ROUTE 7RETURN ROUTE 9C,UNNAMDE ROAD
	ALTERNATE RC	UTINGS.		
	JORDAAN, UNN HADEBE(RICHM	AMED ROADS(MPUMELELO AREA, ROUTE 9C, ROUTE 7 R	ETURN ROU	A(SLANGSPRUIT),UNNAMED ROAD (NANAZANE AREA),CORBETT, JTE 9C,UNNAMED ROADS(FRANCE AREA),ROUTE 9C REGGIE ALAN PATON (DURBAN),LANGALIBALELE(LONGMARKET) RETIEF,
	(RICHMOND),RC	RT LUTHULI(COMMERCIAL),ALAN PATON (DURBAN)ALEXA DUTE 9C, UNNAMED ROADS(FRANCE AREA) ROUTE 9C, R BUZO NGWENYA(SLANGSPRUIT) BAKEWELL, TURNBULL,	OUTE 7,RE	GGIE HADEBE(RICHMOND), FOXHILL, RETURN REGGIE HADEBE TURNROUTE 9C, UNNAMED ROADS(MPUMELELO
	RESTRICTIONS NONE.			
	SPECIAL COND	ITIONS		
	NONE DISPUTES AGA NONE.	INST GRANGE & WESTGATE TAXI ASSOCIATION		
_				

		transport Department: Transport Province of KwaZulu-Natal		GAZETTE LGKZNG46-2023-FEB REGION: ALL		
1)	Application Nur	nber: APP0150591	2)	Gazette Number: LGKZNG46-2023-FEB		
3)	Applicant: NZ Z ID NO. 5201205	ULU	4)	Applicant Address: H 756 NYALA RD KWA MASHU		
5)	Existing Licenc ID NO. NOT APP	e Holder: NOT APPLICABLE PLICABLE	6)	4359 Existing Licence Holder Address: NOT APPLICABLE		
7)	Type of applica	tion: NEW OPERATING LICENCE	8)	Operating Licence Number: LGKZN1403001632		
9)	Vehicle Type: N	IINIBUS	10)	1 X 15 (SEATED) + 0 (STANDING)		
11)	Region: GREAT	ER NORTH				
12.1	2206LN2206RK0	0047573 - KWA-MASHU CAMP TO PINETOWN				
	MALANDELA RO)AD, INANDA ROAD, INANDA HIGHWAY, RIGHT INTO ROAD (M31) LEET INTO CROMPTON STREET RIGH	THE M19, ALONG	3 M19, LEFT INTO SHEPSTONE ROAD, INTO BEVISS ROAD, RIGHT EET AND PROCEED TO THE TAXI RANK IN HILL STREET.		
12.2		00048170 - KWA-MASHU TO PINETOWN				
				6 M19, LEFT INTO SHEPSTONE ROAD, INTO BEVISS ROAD, RIGHT		
12.3		10048164 - FROM KWAMASHU SECTIONS C.D.& B.K 8		ET AND PROCEED TO THE TAXI RANK IN HILL STREET.		
	2.1 C, D & B:					
	UBUBANE ROAD ROAD, INTO INA		REEWAY (N3) ALO	AMANZIMTOTI ROAD, LEFT INTO MALANDELA ROAD, INTO INANDA NG WESTERN FREEWAY (N3), LEFT TO BEREA ROAD NORTH, OLD , LEFT INTO FIELD TO SOLDIER'S WAY TAXI RANK.		
	ALTERNATIVEL	Y.				
	FROM COMMER	CIAL ROAD, RIGHT GARDNER STREET, RIGHT INTO) PINE STREET IN	TO WESTERN FREEWAY.		
	ALTERNATIVEL	Y.				
	MALANDELA RO	DAD, M25, N2, INTO WESTERN FREEWAY (N3).				
	2.2 K & J					
	MKHIWANE ROA RIGHT INTO N2	AD, RIGHT INTO NYALA ROAD, INTO UNDLONDLO RE	OAD, RIGHT INTO NG TO WESTERN	TINTO MPANGELE ROAD, LEFT INTO MCAKA ROAD, LEFT INTO MALANDELA ROAD, INANDA ROAD, INTO INDANDA HIGHWAY, FREEWAY (N3), LEFT TO BEREA ROAD NORTH,INTO OLD DUTCH NTO FIELD, TO SOLDIER'S WAY TAXI RANK.		
	ALTERNATIVEL	Y				
	FROM COMMER	CIAL ROAD, RIGHT INTO GARDNER STREET, RIGHT	T INTO PINE STRE	ET TO WESTERN FREEWAY.		
	ALTERNATIVEL	Y.				
	MALANDELA RO	DAD, M25, N2, INTO WESTERN FREEWAY (N3).				
	2.3. L & M:					
	MALANDELA RO FREEWAY (N3),)ad, into inanda road, into inanda highway, f	RIGHT INTO N2 W	TO ZULU ROAD, LEFT INTO NTOMBELA ROAD, RIGHT INTO ESTERN FREEWAY (N3) EAST BOUND, ALONG TO WESTERN HT INTO GREY STREET, LEFT INTO COMMERCIAL, LEFT INTO		
	ALTERNATIVEL	Y.				
	FROM COMMER	CIAL ROAD, RIGHT INTO GARDNER STREET, RIGHT	T INTO PINE STRE	ET TO WESTERN FREEWAY.		
	ALTERNATIVEL	Y.				
	MALANDELA ROAD, M25, N2, INTO WESTERN FREEWAY (N3).					
	ALTERNATIVEL	Y.				
	NYALA ROAD, LEFT INTO PHITHI, INTO MDONI ROAD, NYALA, INTO MBONDWE ROAD, RIGHT INTO SIBISI ROAD, INTO MKHWANAZI ROAD, LEFT INTO MAKHATHINI ROAD, LEFT INTO MLANGENI ROAD, LEFT INTO NTOMBELA ROAD INTO INANDA ROAD, INTOINANDA HIGHWAY, RIGHT INTO N2 INTO WESTERN FREEWAY (N3) EAST BOUND, ALONG TO WESTERN FREEWAY (N3), LEFT TO BEREA ROAD NORTH, INTO OLD DUTCH ROAD, ALICE STREET, RIGHT INTO GREY STREET, LEFT INTO COMMERCIAL, LEFT INTO FIELD STREET, TO SOLDIER'S WAY TAXI RANK.					
	ALTERNATIVEL	Υ.				
	FROM COMMER	CIAL ROAD, RIGHT INTO GARDNER STREET, RIGHT	T INTO PINE STRE	ET TO WESTERN FREEWAY.		
	ALTERNATIVEL	Υ.				
	MALANDELA ROAD, M25, N2 INTO WESTERN FREEWAY (N3).					

2		transport Department: Transport	GAZETTE LGKZNG46-2023-FEB			
4	State of State	Province of KwaZulu-Natal	REGION: ALL			
2.4	2206UW21004R0	00048158 - KWA-MASHU TOWNSHIP TO DURBAN				
	FROM KWA-MAS ALONG THE WE	SHU TAXI RANK, INTO MALANDELA ROAD, INTO INAN	NDA ROAD, INTO INANDA HIGHWAY, RIGHT INTO N2, INTO WESTERN FREEWAY (N3 IRTH, INTO OLD DUTCH ROAD, ALICE STREET, RIGHT INTO GREY STREET, LEFT TAXI RANK.			
	FROM COMMER	CIAL ROAD, TURN RIGHT INTO GARDNER STREET,	RIGHT INTO PINE STREET TO WESTERN FREEWAY.			
		S WAY TAXI RANK, TO FIELD STREET, LEFT INTO L D OFF-RAMP, INANDA HIGHWAY, MALANDELA ROA	EOPOLD STREET, TO CANNONGATE ROAD, INTO WESTERN FREEWAY (N3), INTO			
2.5		00048169 - KWA-MASHU TO STANGER	U.			
	ALONG MALANE		RANK IN STANGER TO VERULAM .ONG THE N2 LEFT INTO M41, ALONG THE M41 RIGHT INTO WICK STREET, LEFT 02, PROCEED ALONG R102, PROCEED ALONG R102 TO STANGER DIRECT AND			
2.6	2206UW2206M10	00048173 - KWA-MASHU TO POINT				
		/I KWA-MASHU TAXI RANK INTO MALANDELA ROAD, ITO BRICKHILL ROAD, INTO POINT ROAD, DIRECT AI	, INTO M25 INTO NORTH COAST ROAD, INTO UMGENI ROAD, LEFT INTO ARGYLE ND RETURN.			
		OM POINT ROAD, RIGHT INTO BAY TERRACE ROAD MALANDELA ROAD, INTO KWA-MASHU TAXI RANK.	, RIGHT INTO STANGER STREET, INTO ARGYLE ROAD, INTO UMGENI ROAD, INTO			
2.7	2206UW2206UD	00048176 - KWA-MASHU TOWNSHIP TO KWA-MASHU	JL&M			
	FROM KWA-MAS	SHU TO CROSSROADS.				
			EFT INTO BHEJANE ROAD, RIGHT INTO HLOBANE ROAD, LEFT INTO NDLONDLO ITO NTOMBELA ROAD INTO MALANDELA ROAD (CROSSROAD TAXI RANK).			
	10.2 FROM KWA	-MASHU TO M SECTION (NHLUNGWANE).				
			HEJANE ROAD, LEFT INTO NYALA ROAD LEFT INTO MPUKANE ROAD, RIGHT INTO CCESS ROAD, RIGHT INTO M25, INTO BESTER TAXI RANK AND RETURN ALONG THI			
	10.3 FROM KWA	-MASHU TO BESTER				
	FROM KWA-MASHU TAXI RANK TO BESTER VIA MALANDELA ROAD, INTO BHEJANE ROAD, LEFT INTO SIBISI ROAD, RIGHT INTO NYALA ROAD, RIGHT INTO BUNGEZI ROAD, RIGHT INTO NTUZUMA ACESS ROAD, TO BESTER RANK AND RETURN ALONG THE SAME ROUTE.					
	10.4 FROM KWA	-MASHU TO L SECTION				
		XI RANK INTO MALANDELA ROAD, INTO BHEJANE R O IMBONDWE ROAD, LEFT INTO PHITHI ROAD,DIRE	ROAD, LEFT INTO NYALA ROAD, INTO MBONDWE ROAD,RIGHT INTO INGCEBO			
	10.5 FROM KWA	-MASHU TAXI RANK TO N SECTION.				
			JANE ROAD, LEFT INTO NYALA ROAD, INTO UNDIYAZANA DRIVE, LEFT INTO HINTA DRIVE, LEFT INTO IBOHLOLOLO DRIVE, AND RETURN ALONG THE SAME			
	10.6 KWA-MASH	U TAXI RANK TO K & J.				
		ROAD, LEFT INTO QOPHAMUTHI ROAD, LEFT INTO	O MKHIWANE ROAD, LEFT INTO MCAKA ROAD, RIGHT INTO MPANGELE ROAD, LEF SAGWACA ROAD, RIGHT INTO NKONJANE ROAD LEFT INTO MALANDELA ROAD,			
12.8	2206UW2206RK	00048168 - KWA-MASHU TO PINETOWN				
	3 A. FROM APPROVED TAXI RANK IN KWA-MASHU TO APPROVED TAXI RANK IN PINETOWN VIA BESTER, CROSSROADS DIRECT AND RETURN.ALONG MALANDELA ROAD, LEFT INTO BHEJANE ROAD, ALONG BHEJANE ROAD, LEFT INTO SIBISI ROAD, RIGHT INTO NYALA ROAD, RIGHT INTO BHUNGEZI ROAD, RIGHT INTO NTUZUMA ACCESS, RIGHT INTO M25 ON- RAMP AND PROCEED TO BESTER'S TAXI RANK.					
		DELA ROAD, LEFT INTO BHEJANE ROAD, RIGHT INTO ROSSROADS TAXI RANK.	D ZULU ROAD, LEFT INTO NTOMBELA ROAD, LEFT INTO MALANDELA ROAD AND			
	INTO THE N2, RI		DUTES ABOVE INTO AND ALONG MALANDELA ROAD, INTO INANDA ROAD, RIGHT ENUE, RIGHT INTO OLD MAIN ROAD (M31), LEFT INTO CROMPTON ROAD, RIGHT			
2.9	2206UW2206U20	00048172 - KWA-MASHU TO VERULAM				
	R102, ALONG R ² R102, ALONG R ²	102, RIGHT INTO WICKS STREET, LEFT INTO IRELAN 102, RIGHT INTO NORTHERN DRIVE, RIGHT INTO PH O BHUNGEZI ROAD, LEFT INTO NYALA, RIGHT INTO	DAD, RIGHT INTO ABERDARE DRIVE, LEFT INTO PHOENIX HIGHWAY, LEFT INTO ID STREET, RIGHT INTO MOSS STREET RIGHT INTO WICKS STREET, LEFT INTO IOENIX HIGHWAY, RIGHT INTO INDUSTRIAL PARK ROAD, INTO NTUZUMA ACCESS I BHEJANE ROAD AND PROCEED TO THE RANK ON MALANDELA ROAD AT KWA-			
2.10	2206UW2206UJ0	0048174 - KWA-MASHU TO KWA-MASHU B D				
	ROAD, LEFT INT PHEPHELO ROA	O SIKHINDI ROAD, LEFT INTO GIYA ROAD, RIGHT IN D, RIGHT INTO MQHINO ROAD, RIGHT INTO THABA D, INTO SIGWEGWE ROAD, INTO UMSUNDUZI ROAD	JZI ROAD) INTO AMANZIMTOTI ROAD, UBUBANE ROAD, LEFT INTO ISIHLABELELO ITO THA ROAD, RIGHT INTO SIKHINDI ROAD AND BACK TO ISIHLABELELO ROAD, VIA I TO KWA-MASHU TAXI RANK (UMSUNDUZI RANK) AND BACK WITH THE SAME			

		transport Department: Transport Province of KwaZulu-Nat	_ tal	GAZETTE LGKZNG46-2023-FEB REGION: ALL		
12.11	2206UW2206UW	/00048175 - CROSSROADS TO KWA-M	MASHU			
			ANDELA ROAD, INTO UBUBANE ROAD, RIGHT INTO INGO ROAD AND RETURN BACK ALONG THE SAME			
	FROM CROSSROADS TAXI RANK TO KWA-MASHU STATION VIA MALANDELA ROAD, RIGHT INTO NTOMBELA ROAD, RIGHT INTO ZULU ROAD, LEFT INTO LUTHULI ROAD, RIGHT INTO NDLONDLO ROAD, RIGHT INTO HLOBANI ROAD, LEFT INTO BHEJANE ROAD INTO KWA-MASHU TAXI RANK (MALANDELA ROAD) AND RETURN ALONG THE SAME ROUTE.					
12.12	2206LN21004S0	0047566 - KWA-MASHU TO DURBAN				
	ALONG THE WE		OAD, INTO INANDA ROAD, INTO INANDA HIGHWAY, EREA ROAD NORTH, INTO OLD DUTCH ROAD, ALIC OLDIER'S WAY TAXI RANK.			
	FROM COMMER	CIAL ROAD RIGHT INTO GARDNER S	STREET, RIGHT INTO PINE STREET, TO WESTERN I	FREEWAY.		
			ER'S WAY TAXI RANK, TO FIELD STREET, LEFT INT(COAD OFF-RAMP, INANDA HIGHWAY, MALANDELA R			
12.13	2206LN2206RK0	0047567 - KWA-MASHU CAMP TO PIN	NETOWN			
	BHUNGEZI ROA	D, RIGHT INTO NTUZUMA ACCESS, F	ANE ROAD, ALONG BHEJANE ROAD, LEFT INTO SIB RIGHT INTO M25 ON-RAMP AND PROCEED TO BES D, LEFT INTO NTOMBELA ROAD, LEFT INTO MALAN	TER'S TAXI RANK. * ALONG MALANDELA ROAD,		
	INTO N2, RIGHT	K AT KWAMASHU STATION ALONG A [INTO M19, ALONG THE M19, INTO S ND PROCEED TO THE TAXI RANK.	ANY OF THE ROUTES ABOVE INTO AND ALONG MAI ST JOHN AVENUE, RIGHT INTO OLD MAIN ROAD (MS	LANDELA ROAD, INTO INANDA ROAD, RIGHT 31), LEFT INTO CROMPTON ROAD, RIGHT INTO		
12.14	2206LN22027Q1	0047570 - KWA-MASHU CAMP TO ST	ANGER			
	ALONG MALANE	DELA ROAD, RIGHT INTO M25 ,LEFT	PROVED TAXI RANK IN STANGER VIA VERULAM INTO THE N2, ALONG THE N2, LEFT INTO M41, ALO RIGHT INTO R102, PROCEED ALONG R102, PROCE			
12.15	2206LN2206U20	0047576 - KWA-MASHU CAMP TO VE	RULAM			
	INTO R102, ALO INTO R102, ALO	NG R102, RIGHT INTO WICKS STREE NG R102, RIGHT INTO NORTHERN D LEFT INTO BHUNGEZI ROAD, LEFT I	AD, INTO HUNSLET ROAD, RIGTHT INTO ABERDARE ET, LEFT INTO IRELAND STREET, RIGHT INTO MOSS RIVE, RIGHT INTO PHOENIX HIGHWAY, RIGHT INTO INTO NYALA, RIGHT INTO BHEJANE ROAD AND PRO	S STREET, RIGHT INTO WICKS STREET, LEFT D INDUSTRIAL PARK ROAD, INTO NTUZUMA		
12.16	2206LN2206M10	0047580 - KWA-MASHU CAMP TO PO	TNIC			
		HU TAXI RANK INTO MALANDELA RO . ROAD, INTO POINT ROAD, DIRECT /	OAD, INTO M25 INTO NORTH COAST ROAD, INTO U AND RETURN.	VIGENI ROAD, LEFT INTO ARGYLE ROAD, RIGHT		
		DAD, RIGHT INTO BAYTERRACE ROA YAMASHU TAXI RANK.	AD, RIGHT INTO STANGER STREET, INTO ARGYLE F	ROAD, INTO UMGENI ROAD, INTO MALANDELA		
12.17	2206LN2206LN0	0047583 - KWA-MASHU CAMP TO C,E	B & D ROUTES			
	ROAD, LEFT INT RIGHT INTO SIK	O SIKHINDI ROAD, LEFT INTO GIYA I	ANK (UMSUNDUZI ROAD) INTO AMANZIMTOTI ROAD ROAD, RIGHT INTO PHEPHELO ROAD, RIGHT INTO ELO ROAD, VIA UMBANDO ROAD, INTO SIGWEGWE HE SAME ROUTE TO C, B & D.	MQHINO ROAD, RIGHT INTO THABATHA ROAD,		
12.18	2206LN2206LN0	0047585 - CROSSROADS TAXI RANK	TO KWAMASHU STATION VIA C & D.			
			ALANDELA ROAD, INTO UBUBANE ROAD, RIGHT INT INGO ROAD AND RETURN BACK ALONG THE SAME			
	INTO LUTHULI F	SROADS TAXI RANK TO KWAMASHU ROAD, RIGHT INTO NDLONDLO ROAD DAD) AND RETURN ALONG THE SAM	STATION VIA MALANDELA ROAD, RIGHT INTO NTO D, RIGHT INTO HLOBANI ROAD, LEFT INTO BHEJANI //E ROUTE BACK.	MBELA ROAD, RIGHT INTO ZULU ROAD, LEFT E ROAD INTO KWAMASHU TAXI RANK		
12.19	2206LN2206LN0	0047586 - KWA-MASHU TO KWA-MAS	SHU L AND M SECTION			
			DAD, LEFT INTO BHEJANE ROAD, RIGHT INTO NYAL JZUMA ACCESS ROAD, RIGHT INTO M25, INTO BES ⁻¹			
			ANDELA ROAD, INTO BHEJANE ROAD, LEFT INTO S SS ROAD, TO BESTER RANK AND RETURN SAME R			
	MBONDWE ROA	D, LEFT INTO INGCEBO DRIVE, LEFT	AD, INTO BHEJANE ROAD, LEFT INTO MPUNZI ROAD T INTO IMBONDWE ROAD, LEFT INTO PHITHI ROAD			
12.20		0047587 - KWA-MASHU TO K & J				
		ROAD, LEFT INTO QOPHAMUTHI RO	OAD, RIGHT INTO MKHIWANE ROAD, LEFT INTO MC OAD, LEFT INTO SAGWACA ROAD, RIGHT INTO NKC			

		transport Department: Transport Province of KwaZulu-Natal	GAZETTE LGKZNG46-2023-FEB REGION: ALL
12.21	2206LS21004R0	0048153 - KWA-MASHU SECTIONS TO DURBAN	
	2. FROM KWAM	ASHU SECTIONS C, D& B, K & J & L & M TO DURBAN.	
	2.1. C, D & B.		
	ROAD INTO INA	NDA HIGHWAY, RIGHT INTO N2, INTO WESTERN FREEWAY	LEFT TO UMANZIMTOTI ROAD, LEFT INTO MALANDELA ROAD, INTO INANDA Y (N3) ALONG WESTERN FREEWAY (N3), LEFT TO BEREA ROAD, OLD DUTCH IAL, LEFT INTO FIELD STREET TO SOLDIER'S WAY TAXI RANK.
	ALTERNATIVEL	Y.	
	FROM COMMER	CIAL ROAD, RIGHT GARDNER STREET, RIGHT INTO PINE	STREET INTO WESTERN FREEWAY.
	ALTERNATIVEL	Υ.	
	MALANDELA RC	DAD, M25, N2, INTO WESTERN FREEWAY (N3).	
	2.2 K & J		
	MKHIWANE ROA INTO N2 INTO W	AD, RIGHT INTO NYALA ROAD, INTO UNDLONDLO ROAD,R	OAD, RIGHT INTO MPANGELE ROAD, LEFT INTO MCAKA ROAD, LEFT INTO IGHT INTO MALANDELA ROAD, INANDA ROAD, INTO INANDA HIGHWAY,RIGHT IRN FREEWAY (N3) LEFT TO BEREA ROAD NORTH, INTO OLD DUTCH ROAD, T INTO FIELD STREET, TO SOLDIER'S WAY TAXI RANK.
	ALTERNATIVEL	Y.	
	FROM COMMER	RCIAL ROAD, RIGHT INTO GARNER STREET, AND RIGHT IN	NTO PINE STREET TO WESTERN FREEWAY.
	ALTERNATIVEL	Υ.	
	MALANDELA RC	DAD, M25, N2 INTO WESTERN FREEWAY (N3).	
	2.3 L & M.		
	NTOMBELA ROA BOUND, ALONG	AD, RIGHT INTO MALANDELA ROAD, INTO INANDA ROAD, I	AD, LEFT INTO LUTHULI ROAD, RIGHT INTO ZULU ROAD, LEFT INTO NTO INANDA HIGHWAY, RIGHT INTO N2 INTO WESTERN FREEWAY (N3) EAST RTH, INTO OLD DUTCH ROAD, ALICE STREET, RIGHT INTO GREY STREET, TAXI RANK.
	ALTERNATIVEL	Y.	
	FROM COMMER	CIAL ROAD, RIGHT INTO GARDNER STREET, RIGHT INTO	PINE STREET TO WESTERN FREEWAY.
	ALTERNATIVEL	Υ.	
	MALANDELA RC	DAD, M25, N2, INTO WESTERN FREEWAY (N3).	
	ALTERNATIVEL	Υ.	
	MLANGENI RÓA BOUND, ALONG	D, LEFT INTO NTOMBELA ROAD INTO INANDA ROAD, INTO	OWE ROAD, RIGHT INTO SIBISI ROAD, INTO MKHWANAZI ROAD, LEFT INTO) INANDA HIGHWAY, RIGHT INTO N2 INTO WESTERN FREEWAY (N3) EAST RTH, INTO OLD DUTCH ROAD, ALICE STREET, RIGHT INTO GREY STREET, TAXI RANK.
	ALTERNATIVEL	Y.	

FROM COMMERCIAL ROAD, RIGHT INTO GARDNER STREET, RIGHT INTO PINE STREET TO WESTERN FREEWAY.

		transport Department: Transport Province of KwaZulu-Natal		GAZETTE LGKZNG46-2023-FEB REGION: ALL
1)	Application Nun	nber: APP0150593	2)	Gazette Number: LGKZNG46-2023-FEB
3)	Applicant: SC C ID NO. 80112507 Association: TU		4)	Applicant Address: P.O BOX 380 TUGELA FERRY
5)	Existing Licence ID NO. NOT APP	e Holder: NOT APPLICABLE PLICABLE	6)	3010 Existing Licence Holder Address: NOT APPLICABLE
7)	Type of applicat	tion: NEW OPERATING LICENCE	8)	Operating Licence Number: NOTAVAILABLE
9)	Vehicle Type: M	IINIBUS	10)	1 X 15 (SEATED) + 0 (STANDING)
11)	Region: UMZINY	YATHI		
12.1	MBANGWENI, OI WITH RETIEF, TI	PHATE, OPHATE, THEN TURN LEFT WITH P73 TO R74	, THEN TURN R	A-KOPI, THEN KWAKOPI TURN RIGHT WITH P128 PASS IGHT WITH R74 STRAIGHT TO RETIEF STREET, THEN TURN LEFT TREET TO WEENEN TAXI RANK DROP OFF AND RETURN BACK
12.2	STATION, CARR		DBOTS, TURN L	/ R33 PASS CWAKA, PASS POMEROY, PASS HELPMEKAAR POLICE EFT INTO WILSON STREET, TURN WITH VICTORIA STREET, THEN ITH PASSENGERS USING THE SAME ROUTE.
12.3				/ R33, TURN RIGHT INTO P1272 PASS SIVIVANENI PICK AND DROP, NI DROP OFF AND PICK UP AND RETURN USING THE SAME ROUTE
12.4				OSPITAL, PASS NGIDI PICK UP AND DROP OFF PASS CWAKA THEN /ENI AND RETURN WITH THE PASSENGERS USING THE SAME
12.5	FROM APPROVE	2202C722068T10052777 - TUGELA FERRY TO PIETERMARITZBURG FROM APPROVED TAXI RANK IN TUGELA FERRY INTO R33 PASS GREYTOWN, PASS NEW HANOVER INTO OLD GREYTOWN ROAD INTO PIETERMARITZBURG TAXI RANK, RETURN ALONG FORWARD ROUTE IN REVERSE.		
12.6	FROM APPROVE			ASTLE PASS VOLKSRUST, STANDERTON PASS BALFOUR INTO AND RETURN ALONG THE FORWARD ROUTE IN RESERVE.
12.7		0052780 - TUGELA FERRY TO GREYTOWN ED TAXI RANK IN TUGELA FERRY INTO R33 ROADS, P	ASS KEATES D	RIFT - INTO GREYTOWN TAXI RANK RETURN ALONG THE SAME
12.8		0052781 - TUGELA FERRY TO POMEROY ED TAXI RANK IN TUGELA FERRY INTO R33 AND PRO(CEED TO POME	ROY TAXI RANK, RETURN ALONG THE SAME ROUTE.
12.9	FROM APPROVE			NEW HANOVER INTO OLD GREYTOWN ROAD INTO N3 DROP OFF IND LOAD PASSENGERS, RETURN ALONG THE FORWARD ROUTE

	transport Department: Transport Province of KwaZulu-N	latal	GAZETTE LGKZNG46-2023-FEB REGION: ALL
1)	Application Number: APP0150595	2)	Gazette Number: LGKZNG46-2023-FEB
3)	Applicant: S MPANZA ID NO. 0005125861087 Association: TUGELA FERRY TAXI ASSOCIAT	4) TON	Applicant Address: P.O BOX 12277 TUGELA FERRY 3010
5)	Existing Licence Holder: NOT APPLICABLE ID NO. NOT APPLICABLE	6)	Existing Licence Holder Address: NOT APPLICABLE
7)	Type of application: NEW OPERATING LICEN	CE 8)	Operating Licence Number: NOTAVAILABLE
9)	Vehicle Type: MINIBUS	10)	1 X 15 (SEATED) + 0 (STANDING)
11)	Region: UMZINYATHI		
12.1		ET TILL SECOND ROBOTS, TURN	W R33 PASS CWAKA, PASS POMEROY, PASS HELPMEKAAR POLICE LEFT INTO WILSON STREET, TURN WITH VICTORIA STREET, THEN VITH PASSENGERS USING THE SAME ROUTE.
12.2			W R33, TURN RIGHT INTO P1272 PASS SIVIVANENI PICK AND DROP, INI DROP OFF AND PICK UP AND RETURN USING THE SAME ROUTE
12.3			HOSPITAL, PASS NGIDI PICK UP AND DROP OFF PASS CWAKA THEN WENI AND RETURN WITH THE PASSENGERS USING THE SAME
12.4	2202C722068T10052777 - TUGELA FERRY TO PIET FROM APPROVED TAXI RANK IN TUGELA FERRY PIETERMARITZBURG TAXI RANK, RETURN ALONG	INTO R33 PASS GREYTOWN, PASS	S NEW HANOVER INTO OLD GREYTOWN ROAD INTO
12.5		POMEROY, DUNDEE PASS NEW C	CASTLE PASS VOLKSRUST, STANDERTON PASS BALFOUR INTO AND RETURN ALONG THE FORWARD ROUTE IN RESERVE.
12.6	2202DH2202DH00052781 - TUGELA FERRY TO PO FROM APPROVED TAXI RANK IN TUGELA FERRY		EROY TAXI RANK, RETURN ALONG THE SAME ROUTE.
12.7		INTO R33 PASS GREYTOWN PASS	NEW HANOVER INTO OLD GREYTOWN ROAD INTO N3 DROP OFF AND LOAD PASSENGERS, RETURN ALONG THE FORWARD ROUTE
12.8	OPHATHE AREA THEN TURN LEFT INT R74 PASS	MHLUMBA, PASS BUSANI, PASS K	A-KOPI TURN RIGHT INTO P368 PASS MBANGWENI AREA, PASS WA-NHLIWE TURN INTO REIEF STRAIGHT TO WEENEN THEN TURN TAXI RANK AND RETURN ALONG THE SAME ROUTE.

		transport Department: Transport Province of KwaZulu-Natal		GAZETTE LGKZNG46-2023-FEB REGION: ALL
1)	Application Nun	nber: APP0150596	2)	Gazette Number: LGKZNG46-2023-FEB
3)	Applicant: S MP ID NO. 00051258 Association: TU		4)	Applicant Address: P.O BOX 12277 TUGELA FERRY 3010
5)	Existing Licence ID NO. NOT APP	e Holder: NOT APPLICABLE LICABLE	6)	Existing Licence Holder Address: NOT APPLICABLE
7)	Type of applicat	ion: NEW OPERATING LICENCE	8)	Operating Licence Number: NOTAVAILABLE
9)	Vehicle Type: M	INIBUS	10)	1 X 15 (SEATED) + 0 (STANDING)
11)	Region: UMZINY	/ATHI		
12.1	MBANGWENI, OF WITH RETIEF, TU		N TURN R	A-KOPI, THEN KWAKOPI TURN RIGHT WITH P128 PASS IGHT WITH R74 STRAIGHT TO RETIEF STREET, THEN TURN LEFT TREET TO WEENEN TAXI RANK DROP OFF AND RETURN BACK
12.2	STATION, CARR		Ś, TURN L	V R33 PASS CWAKA, PASS POMEROY, PASS HELPMEKAAR POLICE EFT INTO WILSON STREET, TURN WITH VICTORIA STREET, THEN ITH PASSENGERS USING THE SAME ROUTE.
12.3				V R33, TURN RIGHT INTO P1272 PASS SIVIVANENI PICK AND DROP, NI DROP OFF AND PICK UP AND RETURN USING THE SAME ROUTE
12.4				IOSPITAL, PASS NGIDI PICK UP AND DROP OFF PASS CWAKA THEN VENI AND RETURN WITH THE PASSENGERS USING THE SAME
12.5	FROM APPROVE	0052777 - TUGELA FERRY TO PIETERMARITZBURG ED TAXI RANK IN TUGELA FERRY INTO R33 PASS GREYTO BURG TAXI RANK, RETURN ALONG FORWARD ROUTE IN R		NEW HANOVER INTO OLD GREYTOWN ROAD INTO
12.6	FROM APPROVE			ASTLE PASS VOLKSRUST, STANDERTON PASS BALFOUR INTO AND RETURN ALONG THE FORWARD ROUTE IN RESERVE.
12.7		0052781 - TUGELA FERRY TO POMEROY ED TAXI RANK IN TUGELA FERRY INTO R33 AND PROCEEE		ROY TAXI RANK, RETURN ALONG THE SAME ROUTE.
12.8	FROM APPROVE			NEW HANOVER INTO OLD GREYTOWN ROAD INTO N3 DROP OFF AND LOAD PASSENGERS, RETURN ALONG THE FORWARD ROUTE

	transport Department: Transport Province of KwaZulu-Natal		GAZETTE LGKZNG46-2023-FEB REGION: ALL
1)	Application Number: APP0150598	2)	Gazette Number: LGKZNG46-2023-FEB
3)	Applicant: S MPANZA ID NO. 0005125861087 Association: TUGELA FERRY TAXI ASSOCIATION	4)	Applicant Address: P.O BOX 12277 TUGELA FERRY 3010
5)	Existing Licence Holder: NOT APPLICABLE ID NO. NOT APPLICABLE	6)	Existing Licence Holder Address: NOT APPLICABLE
7)	Type of application: NEW OPERATING LICENCE	8)	Operating Licence Number: NOTAVAILABLE
9)	Vehicle Type: MINIBUS	10)	1 X 15 (SEATED) + 0 (STANDING)
11)	Region: UMZINYATHI		
12.1	196RCN8500T636 - FROM TUGELA FERRY TAXI RANK TURN LEFT INTO F STATION, CARRY ON WITH R33 TO WILSON STREET TILL SECOND ROB TURN LEFT TO DUNDEE TAXI RANK, DROP OFF AND PICK UP AND RETL	OTS, TURN L	EFT INTO WILSON STREET, TURN WITH VICTORIA STREET, THEN
12.2	196RCN8500T644 - FROM TUGELA FERRY TAXI RANK TURN LEFT INTO F PASS MANDLENI, PICK UP AND DROP PASS KWAPARAFFINI STRAIGHT		
12.3	196RCN8500T660 - FROM TUGELA FERRY TAXI RANK TURN RIGHT INTO TURN LEFT WITH P281, PASS GUNJANA PICK AND DROP AT MILWENI AF ROUTE) R33 PASS H REA OR MZW	OSPITAL, PASS NGIDI PICK UP AND DROP OFF PASS CWAKA THEN /ENI AND RETURN WITH THE PASSENGERS USING THE SAME
12.4	2202C722068T10052777 - TUGELA FERRY TO PIETERMARITZBURG FROM APPROVED TAXI RANK IN TUGELA FERRY INTO R33 PASS GREYT PIETERMARITZBURG TAXI RANK, RETURN ALONG FORWARD ROUTE IN		NEW HANOVER INTO OLD GREYTOWN ROAD INTO
12.5	2202DH1205GJ10052783 - TUGELA FERRY TO JOHANNESBURG: FROM APPROVED RANK IN TUGELA FERRY PASS POMEROY,DUNDEE P HEIDELBURG INTO N3 PROCEED TO JOHANNESBURG TAXI RANK OFFL		
12.6	2202DH2202DH00052781 - TUGELA FERRY TO POMEROY FROM APPROVED TAXI RANK IN TUGELA FERRY INTO R33 AND PROCE	ED TO POME	ROY TAXI RANK, RETURN ALONG THE SAME ROUTE.
12.7	2202DH2206LS10052782 - TUGELA FERRY TO DURBAN FROM APPROVED TAXI RANK IN TUGELA FERRY INTO R33 PASS GREYT PASSENGERS ONLY AT PINETOWN M13, BACK INTO N3 INTO ALICE STF IN RESERVE.		
12.8	KZPRERC2712260 - FROM TUGELA FERRY TAXI RANK TURN LEFT INTO OPHATHE AREA THEN TURN LEFT INT R74 PASS MHLUMBA, PASS BUSA LEFT INTO BELL STREET AND TURN LEFT INTO VALLEY STREET, TURN I	ANI, PASS KV	VA-NHLIWE TURN INTO REIEF STRAIGHT TO WEENEN THEN TURN

		transport Department: Transport Province of KwaZulu-Natal		GAZETTE LGKZNG46-2023-FEB REGION: ALL	
1)	Application Nun	1ber: APP0150599	2)	Gazette Number: LGKZNG46-2023-FEB	
3)	Applicant: MB X ID NO. 59072454 Association: TU		4)	Applicant Address: P.O BOX 156 TUGELA FERRY 300	
5)	Existing Licence ID NO. NOT APF	• Holder: NOT APPLICABLE 'LICABLE	6)	Existing Licence Holder Address: NOT APPLICABLE	
7)	Type of applicat	ion: NEW OPERATING LICENCE	8)	Operating Licence Number: NOTAVAILABLE	
9)	Vehicle Type: M	INIBUS	10)	1 X 15 (SEATED) + 0 (STANDING)	
11)	Region: UMZINY	ΆΤΗΙ			
12.1	196RCN8500T620 - FROM TUGELA FERRY TAXI RANK, TURN LEFT WITH R33 TO KWA-KOPI, THEN KWAKOPI TURN RIGHT WITH P128 PASS MBANGWENI, OPHATE, OPHATE, THEN TURN LEFT WITH P73 TO R74, THEN TURN RIGHT WITH R74 STRAIGHT TO RETIEF STREET, THEN TURN LEFT WITH RETIEF, TURN LEFT WITH BELL STREET, TURN RIGHT WITH VOORTREKKER STREET TO WEENEN TAXI RANK DROP OFF AND RETURN BACK WITH PASSENGERS USING THE SAME ROUTE.				
12.2		196RCN8500T644 - FROM TUGELA FERRY TAXI RANK TURN LEFT INTO R33, FOLLOW R33, TURN RIGHT INTO P1272 PASS SIVIVANENI PICK AND DROP, PASS MANDLENI, PICK UP AND DROP PASS KWAPARAFFINI STRAIGHT TO MANDLENI DROP OFF AND PICK UP AND RETURN USING THE SAME ROUTE			
12.3	196RCN8500T660 - FROM TUGELA FERRY TAXI RANK TURN RIGHT INTO R33 PASS HOSPITAL, PASS NGIDI PICK UP AND DROP OFF PASS CWAKA THEN TURN LEFT WITH P281, PASS GUNJANA PICK AND DROP AT MILWENI AREA OR MZWENI AND RETURN WITH THE PASSENGERS USING THE SAME ROUTE				
12.4	2202C722068T10052777 - TUGELA FERRY TO PIETERMARITZBURG FROM APPROVED TAXI RANK IN TUGELA FERRY INTO R33 PASS GREYTOWN, PASS NEW HANOVER INTO OLD GREYTOWN ROAD INTO PIETERMARITZBURG TAXI RANK, RETURN ALONG FORWARD ROUTE IN REVERSE.				
12.5	2202DH2202C710052780 - TUGELA FERRY TO GREYTOWN FROM APPROVED TAXI RANK IN TUGELA FERRY INTO R33 ROADS, PASS KEATES DRIFT - INTO GREYTOWN TAXI RANK RETURN ALONG THE SAME ROUTE.				
12.6	2202DH2202DH00052781 - TUGELA FERRY TO POMEROY FROM APPROVED TAXI RANK IN TUGELA FERRY INTO R33 AND PROCEED TO POMEROY TAXI RANK, RETURN ALONG THE SAME ROUTE.				
12.7	2202DH2206LS10052782 - TUGELA FERRY TO DURBAN FROM APPROVED TAXI RANK IN TUGELA FERRY INTO R33 PASS GREYTOWN PASS NEW HANOVER INTO OLD GREYTOWN ROAD INTO N3 DROP OFF PASSENGERS ONLY AT PINETOWN M13, BACK INTO N3 INTO ALICE STREET DROP AND LOAD PASSENGERS, RETURN ALONG THE FORWARD ROUTE IN RESERVE.				
12.8		09 - FROM TUGELA FERRY TAXI TURN LEFT INTO R33 I BINE,FABENI STADIUM, EZILIMENI,KEATE'S DRIFT,EMA		OP OFF PASSENGERS ONLY.CARRY ON WITH R33 DROP-OFF AT MPANZA AND RETURN ALONG THE SAME ROUTE.	

		transport Department: Transport Province of KwaZulu-Natal		GAZETTE LGKZNG46-2023-FEB REGION: ALL	
1)	Application Num	nber: APP0150600	2)	Gazette Number: LGKZNG46-2023-FEB	
3)	Applicant: C MP ID NO. 97041257 Association: TU		4)	Applicant Address: P.O BOX12277 TUGELA FERRY 3010	
5)	Existing Licence ID NO. NOT APP	• Holder: NOT APPLICABLE LICABLE	6)	Existing Licence Holder Address: NOT APPLICABLE	
7)	Type of applicat	ion: NEW OPERATING LICENCE	8)	Operating Licence Number: NOTAVAILABLE	
9)	Vehicle Type: M	INIBUS	10)	1 X 15 (SEATED) + 0 (STANDING)	
11)	Region: UMZINY	ΆΤΗΙ			
12.1	MBANGWENI, OF WITH RETIEF, TU	196RCN8500T620 - FROM TUGELA FERRY TAXI RANK, TURN LEFT WITH R33 TO KWA-KOPI, THEN KWAKOPI TURN RIGHT WITH P128 PASS MBANGWENI, OPHATE, OPHATE, THEN TURN LEFT WITH P73 TO R74, THEN TURN RIGHT WITH R74 STRAIGHT TO RETIEF STREET, THEN TURN LEFT WITH RETIEF, TURN LEFT WITH BELL STREET, TURN RIGHT WITH VOORTREKKER STREET TO WEENEN TAXI RANK DROP OFF AND RETURN BACK WITH PASSENGERS USING THE SAME ROUTE.			
12.2	STATION, CARR	196RCN8500T636 - FROM TUGELA FERRY TAXI RANK TURN LEFT INTO R33, FOLLOW R33 PASS CWAKA, PASS POMEROY, PASS HELPMEKAAR POLICE STATION, CARRY ON WITH R33 TO WILSON STREET TILL SECOND ROBOTS, TURN LEFT INTO WILSON STREET, TURN WITH VICTORIA STREET, THEN TURN LEFT TO DUNDEE TAXI RANK, DROP OFF AND PICK UP AND RETURN BACK WITH PASSENGERS USING THE SAME ROUTE.			
12.3		196RCN8500T644 - FROM TUGELA FERRY TAXI RANK TURN LEFT INTO R33, FOLLOW R33, TURN RIGHT INTO P1272 PASS SIVIVANENI PICK AND DROP, PASS MANDLENI, PICK UP AND DROP PASS KWAPARAFFINI STRAIGHT TO MANDLENI DROP OFF AND PICK UP AND RETURN USING THE SAME ROUTE			
12.4		196RCN8500T660 - FROM TUGELA FERRY TAXI RANK TURN RIGHT INTO R33 PASS HOSPITAL, PASS NGIDI PICK UP AND DROP OFF PASS CWAKA THEN TURN LEFT WITH P281, PASS GUNJANA PICK AND DROP AT MILWENI AREA OR MZWENI AND RETURN WITH THE PASSENGERS USING THE SAME ROUTE			
12.5	FROM APPROVE	2202C722068T10052777 - TUGELA FERRY TO PIETERMARITZBURG FROM APPROVED TAXI RANK IN TUGELA FERRY INTO R33 PASS GREYTOWN, PASS NEW HANOVER INTO OLD GREYTOWN ROAD INTO PIETERMARITZBURG TAXI RANK, RETURN ALONG FORWARD ROUTE IN REVERSE.			
12.6	2202DH1205GJ10052783 - TUGELA FERRY TO JOHANNESBURG: FROM APPROVED RANK IN TUGELA FERRY PASS POMEROY,DUNDEE PASS NEW CASTLE PASS VOLKSRUST,STANDERTON PASS BALFOUR INTO HEIDELBURG INTO N3 PROCEED TO JOHANNESBURG TAXI RANK OFFLOAD, LOAD AND RETURN ALONG THE FORWARD ROUTE IN RESERVE.				
12.7	2202DH2202DH00052781 - TUGELA FERRY TO POMEROY FROM APPROVED TAXI RANK IN TUGELA FERRY INTO R33 AND PROCEED TO POMEROY TAXI RANK, RETURN ALONG THE SAME ROUTE.				
12.8	FROM APPROVE	2202DH2206LS10052782 - TUGELA FERRY TO DURBAN FROM APPROVED TAXI RANK IN TUGELA FERRY INTO R33 PASS GREYTOWN PASS NEW HANOVER INTO OLD GREYTOWN ROAD INTO N3 DROP OFF PASSENGERS ONLY AT PINETOWN M13, BACK INTO N3 INTO ALICE STREET DROP AND LOAD PASSENGERS, RETURN ALONG THE FORWARD ROUTE IN RESERVE.			

		transport Department: Transport Province of KwaZulu-Natal		GAZETTE LGKZNG46-2023-FEB REGION: ALL	
1)	Application Nun	ber: APP0150601	2)	Gazette Number: LGKZNG46-2023-FEB	
3)	Applicant: GN M ID NO. 88011807 Association: MA		4)	Applicant Address: P.O BOX 139 TUGELA FERRY 3010	
5)	Existing Licence ID NO. NOT APP	• Holder: NOT APPLICABLE LICABLE	6)	Existing Licence Holder Address: NOT APPLICABLE	
7)	Type of applicat	ion: NEW OPERATING LICENCE	8)	Operating Licence Number: NOTAVAILABLE	
9)	Vehicle Type: M	INIBUS	10)	1 X 14 (SEATED) + 0 (STANDING)	
11)	Region: UMGUN	IGUNDLOVU			
12.2	FROM MATIMATOLO VIA D1627, TURN LEFT TO R74, PASS WELGEGUND GARAGE, THROUGH GREYTOWN AND JOIN R33, PASS NEW HANOVER TO PIETERMARITZBURG, CHURCH STREET, TURN RIGHT TO PIETERMARITZ STREET TO CHURCH STREET TO RANK (KWAMDAPHUNA), OFFLOAD AND LOAD PASSENGERS BACK TO MATIMATOLO VIA SAME ROUTE (NO PICKING UP IN GREYTOWN). 2202C72100H310054928 - RIETVLEI TO PIETERMARITZBURG FROM RIET VLEI TAXI RANK VIA R74, PASS HOWICK TO N3 TO PIETERMARITZBURG, BY CHURCH STREET AND TURN LEFT TO PIETERMARITZ STREET				
12.3	AND AGAIN TO CHURCH STREET TO KWAMDAPHUNA RANK WHERE WE OFFLOAD AND LOAD PASSENGERS BACK TO RIETVLEI. 2202C7202C700054924 - ESHANE TO GREYTOWN FROM SHANE VIA D1627 AND R74, PASS WELGEGUND GARAGE TO GREYTOWN TURN LEFT TO SURGENT STREET OFFLOAD AND LOAD PASSENGERS BACK TO SHANE VIA SAME ROUTE.				
12.4	2202C72202C700054929 - ENTEMBENI TO GREYTOWN				
	FROM NTEMBISWENI VIA D1327 TO R74 PASS WELGEGUND GARAGE TO GREYTOWN TURN LEFT TO MATLAND STREET RIGHT INTO SURGENT STREET TO THE RANK OFF LOAD AND LOAD BACK TO MATIMATOLO VIA SAME ROUTE.				
12.5	2202C72202C700	054930 - MBALANE TO GREYTOWN			
	FROM MBALANE VIA D21 PASS GREYTOWN TURN TO R622 TO GREYTOWN TURN RIGHT TO DURBAN STREET RIGHT INTO BELL STREET LEFT IN SURGE3NT STREET LOAD BACK TO MBALANE VIA SAME ROUTE.				
12.6	2202C72207KA00054926 - MATIMATOLO TO DURBAN				
				ROUGH GREYTOWN, JOIN R33, PASS NEW HANOVER, PASS EA STREET AND LOAD BACK TO MATIMATOLO USING THE SAME	
12.7	2202C72207KA00	0054927 - ESHANE TO KRANSKOP			
	FROM SHANE VIA D1627 PASS AHRENS TURN RIGHT TO R74, TURN LEFT TO KRANSKOP , TURN LEFT TO THE RANK OFFLOAD AND LOAD PASSENGERS BACK TO MATIMATOLO VIA SAME ROUTE.				

		transport Department: Transport Province of KwaZulu-Natal		GAZETTE LGKZNG46-2023-FEB REGION: ALL	
1)	Application Num	nber: APP0150602	2)	Gazette Number: LGKZNG46-2023-FEB	
3)	Applicant: C MP ID NO. 97041257 Association: TU		4)	Applicant Address: P.O BOX12277 TUGELA FERRY 3010	
5)	Existing Licence ID NO. NOT APP	e Holder: NOT APPLICABLE LICABLE	6)	Existing Licence Holder Address: NOT APPLICABLE	
7)	Type of applicat	ion: NEW OPERATING LICENCE	8)	Operating Licence Number: NOTAVAILABLE	
9)	Vehicle Type: M	INIBUS	10)	1 X 15 (SEATED) + 0 (STANDING)	
11)	Region: UMZINY	/ATHI			
12.1	MBANGWENI, OF WITH RETIEF, TU	196RCN8500T620 - FROM TUGELA FERRY TAXI RANK, TURN LEFT WITH R33 TO KWA-KOPI, THEN KWAKOPI TURN RIGHT WITH P128 PASS MBANGWENI, OPHATE, OPHATE, THEN TURN LEFT WITH P73 TO R74, THEN TURN RIGHT WITH R74 STRAIGHT TO RETIEF STREET, THEN TURN LEFT WITH RETIEF, TURN LEFT WITH BELL STREET, TURN RIGHT WITH VOORTREKKER STREET TO WEENEN TAXI RANK DROP OFF AND RETURN BACK WITH PASSENGERS USING THE SAME ROUTE.			
12.2	STATION, CARR	196RCN8500T636 - FROM TUGELA FERRY TAXI RANK TURN LEFT INTO R33, FOLLOW R33 PASS CWAKA, PASS POMEROY, PASS HELPMEKAAR POLICE STATION, CARRY ON WITH R33 TO WILSON STREET TILL SECOND ROBOTS, TURN LEFT INTO WILSON STREET, TURN WITH VICTORIA STREET, THEN TURN LEFT TO DUNDEE TAXI RANK, DROP OFF AND PICK UP AND RETURN BACK WITH PASSENGERS USING THE SAME ROUTE.			
12.3		196RCN8500T644 - FROM TUGELA FERRY TAXI RANK TURN LEFT INTO R33, FOLLOW R33, TURN RIGHT INTO P1272 PASS SIVIVANENI PICK AND DROP, PASS MANDLENI, PICK UP AND DROP PASS KWAPARAFFINI STRAIGHT TO MANDLENI DROP OFF AND PICK UP AND RETURN USING THE SAME ROUTE			
12.4		196RCN8500T660 - FROM TUGELA FERRY TAXI RANK TURN RIGHT INTO R33 PASS HOSPITAL, PASS NGIDI PICK UP AND DROP OFF PASS CWAKA THEN TURN LEFT WITH P281, PASS GUNJANA PICK AND DROP AT MILWENI AREA OR MZWENI AND RETURN WITH THE PASSENGERS USING THE SAME ROUTE			
12.5	2202C722068T10052777 - TUGELA FERRY TO PIETERMARITZBURG FROM APPROVED TAXI RANK IN TUGELA FERRY INTO R33 PASS GREYTOWN, PASS NEW HANOVER INTO OLD GREYTOWN ROAD INTO PIETERMARITZBURG TAXI RANK, RETURN ALONG FORWARD ROUTE IN REVERSE.				
12.6	2202DH1205GJ10052783 - TUGELA FERRY TO JOHANNESBURG: FROM APPROVED RANK IN TUGELA FERRY PASS POMEROY,DUNDEE PASS NEW CASTLE PASS VOLKSRUST,STANDERTON PASS BALFOUR INTO HEIDELBURG INTO N3 PROCEED TO JOHANNESBURG TAXI RANK OFFLOAD, LOAD AND RETURN ALONG THE FORWARD ROUTE IN RESERVE.				
12.7	2202DH2202DH00052781 - TUGELA FERRY TO POMEROY FROM APPROVED TAXI RANK IN TUGELA FERRY INTO R33 AND PROCEED TO POMEROY TAXI RANK, RETURN ALONG THE SAME ROUTE.				
12.8	FROM APPROVE	2202DH2206LS10052782 - TUGELA FERRY TO DURBAN FROM APPROVED TAXI RANK IN TUGELA FERRY INTO R33 PASS GREYTOWN PASS NEW HANOVER INTO OLD GREYTOWN ROAD INTO N3 DROP OFF PASSENGERS ONLY AT PINETOWN M13, BACK INTO N3 INTO ALICE STREET DROP AND LOAD PASSENGERS, RETURN ALONG THE FORWARD ROUTE IN RESERVE.			

		transport Department: Transport Province of KwaZulu-Natal		GAZETTE LGKZNG46-2023-FEB REGION: ALL	
1)	Application Nun	nber: APP0150603	2)	Gazette Number: LGKZNG46-2023-FEB	
3)	Applicant: MB X ID NO. 59072454 Association: TU		4)	Applicant Address: P.O BOX 156 TUGELA FERRY 300	
5)	Existing Licence ID NO. NOT APP	9 Holder: NOT APPLICABLE LICABLE	6)	Existing Licence Holder Address: NOT APPLICABLE	
7)	Type of applicat	ion: NEW OPERATING LICENCE	8)	Operating Licence Number: NOTAVAILABLE	
9)	Vehicle Type: M		10)	1 X 15 (SEATED) + 0 (STANDING)	
11)	Region: UMZINY	(ATHI			
12.1	MBANGWENI, OF WITH RETIEF, TU	196RCN8500T620 - FROM TUGELA FERRY TAXI RANK, TURN LEFT WITH R33 TO KWA-KOPI, THEN KWAKOPI TURN RIGHT WITH P128 PASS MBANGWENI, OPHATE, OPHATE, THEN TURN LEFT WITH P73 TO R74, THEN TURN RIGHT WITH R74 STRAIGHT TO RETIEF STREET, THEN TURN LEFT WITH RETIEF, TURN LEFT WITH BELL STREET, TURN RIGHT WITH VOORTREKKER STREET TO WEENEN TAXI RANK DROP OFF AND RETURN BACK WITH PASSENGERS USING THE SAME ROUTE.			
12.2		196RCN8500T644 - FROM TUGELA FERRY TAXI RANK TURN LEFT INTO R33, FOLLOW R33, TURN RIGHT INTO P1272 PASS SIVIVANENI PICK AND DROP, PASS MANDLENI, PICK UP AND DROP PASS KWAPARAFFINI STRAIGHT TO MANDLENI DROP OFF AND PICK UP AND RETURN USING THE SAME ROUTE			
12.3	UP AND DROP P	196RCN8500T652 - FROM TUGELA FERRY TAXI RANK TURN RIGHT WITH R33 PASS HOSPITAL TO NGIDI, THEN TURN WITH D1363 PASS STHUBENI PICK UP AND DROP PASS GUNJANA UP TO MLILWENI AREA OF MZWENI DROP OFF AND PICK UP AND RETURN BACK USING THE SAME ROUTE UP TO TUGELA FERRY TAXI RANK.			
12.4	FROM APPROVE	2202C722068T10052777 - TUGELA FERRY TO PIETERMARITZBURG FROM APPROVED TAXI RANK IN TUGELA FERRY INTO R33 PASS GREYTOWN, PASS NEW HANOVER INTO OLD GREYTOWN ROAD INTO PIETERMARITZBURG TAXI RANK, RETURN ALONG FORWARD ROUTE IN REVERSE.			
12.5		2202DH2202C710052780 - TUGELA FERRY TO GREYTOWN FROM APPROVED TAXI RANK IN TUGELA FERRY INTO R33 ROADS, PASS KEATES DRIFT - INTO GREYTOWN TAXI RANK RETURN ALONG THE SAME ROUTE.			
12.6		2202DH2202DH00052781 - TUGELA FERRY TO POMEROY FROM APPROVED TAXI RANK IN TUGELA FERRY INTO R33 AND PROCEED TO POMEROY TAXI RANK, RETURN ALONG THE SAME ROUTE.			
12.7	FROM APPROVE	2202DH2206LS10052782 - TUGELA FERRY TO DURBAN FROM APPROVED TAXI RANK IN TUGELA FERRY INTO R33 PASS GREYTOWN PASS NEW HANOVER INTO OLD GREYTOWN ROAD INTO N3 DROP OFF PASSENGERS ONLY AT PINETOWN M13, BACK INTO N3 INTO ALICE STREET DROP AND LOAD PASSENGERS, RETURN ALONG THE FORWARD ROUTE IN RESERVE.			
12.8	OPHATHE AREA	KZPRERC2712260 - FROM TUGELA FERRY TAXI RANK TURN LEFT INTO R33 TO KWA-KOPI TURN RIGHT INTO P368 PASS MBANGWENI AREA, PASS OPHATHE AREA THEN TURN LEFT INT R74 PASS MHLUMBA, PASS BUSANI, PASS KWA-NHLIWE TURN INTO REIEF STRAIGHT TO WEENEN THEN TURN LEFT INTO BELL STREET AND TURN LEFT INTO VALLEY STREET, TURN RIGHT INTO TAXI RANK AND RETURN ALONG THE SAME ROUTE.			

		transport Department: Transport Province of KwaZulu-Natal		GAZETTE LGKZNG46-2023-FEB REGION: ALL	
1)	Application Num	iber: APP0150604	2)	Gazette Number: LGKZNG46-2023-FEB	
3)	Applicant: C MP ID NO. 97041257 Association: TU		4)	Applicant Address: P.O BOX12277 TUGELA FERRY 3010	
5)	Existing Licence ID NO. NOT APP	• Holder: NOT APPLICABLE LICABLE	6)	Existing Licence Holder Address: NOT APPLICABLE	
7)	Type of applicat	ion: NEW OPERATING LICENCE	8)	Operating Licence Number: NOTAVAILABLE	
9)	Vehicle Type: M	INIBUS	10)	1 X 15 (SEATED) + 0 (STANDING)	
11)	Region: UMZINY	ΆΤΗΙ			
12.1	MBANGWENI, OF WITH RETIEF, TU	196RCN8500T620 - FROM TUGELA FERRY TAXI RANK, TURN LEFT WITH R33 TO KWA-KOPI, THEN KWAKOPI TURN RIGHT WITH P128 PASS MBANGWENI, OPHATE, OPHATE, THEN TURN LEFT WITH P73 TO R74, THEN TURN RIGHT WITH R74 STRAIGHT TO RETIEF STREET, THEN TURN LEFT WITH RETIEF, TURN LEFT WITH BELL STREET, TURN RIGHT WITH VOORTREKKER STREET TO WEENEN TAXI RANK DROP OFF AND RETURN BACK WITH PASSENGERS USING THE SAME ROUTE.			
12.2	STATION, CARR	196RCN8500T636 - FROM TUGELA FERRY TAXI RANK TURN LEFT INTO R33, FOLLOW R33 PASS CWAKA, PASS POMEROY, PASS HELPMEKAAR POLICE STATION, CARRY ON WITH R33 TO WILSON STREET TILL SECOND ROBOTS, TURN LEFT INTO WILSON STREET, TURN WITH VICTORIA STREET, THEN TURN LEFT TO DUNDEE TAXI RANK, DROP OFF AND PICK UP AND RETURN BACK WITH PASSENGERS USING THE SAME ROUTE.			
12.3		196RCN8500T644 - FROM TUGELA FERRY TAXI RANK TURN LEFT INTO R33, FOLLOW R33, TURN RIGHT INTO P1272 PASS SIVIVANENI PICK AND DROP, PASS MANDLENI, PICK UP AND DROP PASS KWAPARAFFINI STRAIGHT TO MANDLENI DROP OFF AND PICK UP AND RETURN USING THE SAME ROUTE			
12.4		196RCN8500T660 - FROM TUGELA FERRY TAXI RANK TURN RIGHT INTO R33 PASS HOSPITAL, PASS NGIDI PICK UP AND DROP OFF PASS CWAKA THEN TURN LEFT WITH P281, PASS GUNJANA PICK AND DROP AT MILWENI AREA OR MZWENI AND RETURN WITH THE PASSENGERS USING THE SAME ROUTE			
12.5	FROM APPROVE	2202C722068T10052777 - TUGELA FERRY TO PIETERMARITZBURG FROM APPROVED TAXI RANK IN TUGELA FERRY INTO R33 PASS GREYTOWN, PASS NEW HANOVER INTO OLD GREYTOWN ROAD INTO PIETERMARITZBURG TAXI RANK, RETURN ALONG FORWARD ROUTE IN REVERSE.			
12.6	2202DH1205GJ10052783 - TUGELA FERRY TO JOHANNESBURG: FROM APPROVED RANK IN TUGELA FERRY PASS POMEROY,DUNDEE PASS NEW CASTLE PASS VOLKSRUST,STANDERTON PASS BALFOUR INTO HEIDELBURG INTO N3 PROCEED TO JOHANNESBURG TAXI RANK OFFLOAD, LOAD AND RETURN ALONG THE FORWARD ROUTE IN RESERVE.				
12.7	2202DH2202DH00052781 - TUGELA FERRY TO POMEROY FROM APPROVED TAXI RANK IN TUGELA FERRY INTO R33 AND PROCEED TO POMEROY TAXI RANK, RETURN ALONG THE SAME ROUTE.				
12.8	FROM APPROVE	2202DH2206LS10052782 - TUGELA FERRY TO DURBAN FROM APPROVED TAXI RANK IN TUGELA FERRY INTO R33 PASS GREYTOWN PASS NEW HANOVER INTO OLD GREYTOWN ROAD INTO N3 DROP OFF PASSENGERS ONLY AT PINETOWN M13, BACK INTO N3 INTO ALICE STREET DROP AND LOAD PASSENGERS, RETURN ALONG THE FORWARD ROUTE IN RESERVE.			

		transport Department: Transport	-		GAZETTE LGKZNG46-2023-FEB	
	State State	Province of KwaZulu-Na	tal		REGION: ALL	
1)	Application Num	ber: APP0150607	2))	Gazette Number: LGKZNG46-2023-FEB	
3)	Applicant: KA M. ID NO. 73030506 Association: IXC		4) TION)	Applicant Address: P O BOX183 IXOPO 3276	
5)	Existing Licence ID NO. NOT APP	Holder: NOT APPLICABLE LICABLE	6)	Existing Licence Holder Address: NOT APPLICABLE	
7)	Type of applicat	on: NEW OPERATING LICENCE	8)	Operating Licence Number: NOTAVAILABLE	
9)	Vehicle Type: M	NIBUS	1	0)	1 X 15 (SEATED) + 0 (STANDING)	
11)	Region: HARRY	GWALA				
12.1	22069U22068T10	051090 - IXOPO TO PIETERMARITZI	BURG			
	FROM IXOPO RANK, TURN RIGHT INTO P312 ROAD, TURN TO LEFT P5-2 ROAD (R 56) CROSSING UMKOMAAS RIVER BRIDGE; PASS OUTSIDE RICHMOND, THORNVILLE INTO ALEXANDER ROAD, PIETERMARITZBURG TURN LEFT DURBAN ROAD - CHIEF ALBERT LUTHULI (COMMERCIAL) STREET, TURN RIGHT INTO LANGALIBALELE (LONGMARKET) STREET, TURN LEFT INTO BOSHOFF STREET, INTO PROFESSOR NYEMBEZI (SYMMONDS) CENTER TAXI RANK AND RETURN TO IXOPO USING THE SAME ROUTE.					
12.2	22069U22069U00	051091 - IXOPO TO BLAZIUS STORI	Ξ			
		XI RANK, TURN RIGHT INTO P 312, ASSENGERS AND RETURN TO IXO			ONNYBROOK VILLAGE TO BLAZIUS STORE, WITH PICKING & ROUTE.	
12.3		051092 - IXOPO TO HIGHFLATS				
	TURN LEFT INTO				O P 22-2 ROAD TO HIGHFLATS AND ABOUT 25KM FROM IXOPO ASSENGERS ALONG THE ROUTE. RETURN TO IXOPO USING THE	
12.4	22069U22069U00	051094 - IXOPO TO EMASAMINI				
	ROAD P507 INTC		DO STORE OR D232 GOYIN		ABOUT 25KM TURN RIGHT INTO P114 ROAD OR ALTERNATIVE KRALL EMASAMINI. PICKING AND DROPPING PASSENGERS	
12.5	22069U22069U00	051095 - IXOPO TO HLANGANANI				
) P23–1 ROAD AND ALTERNATIVE ROAD TO IE ROUTE. RETURN ROUTE TO IXOPO USING THE SAME ROUTE.	
12.6	22069U22069U00	051096 - IXOPO TO LUFAFA				
					NTO D64 ROAD AND ALTERNATIVE ROAD INTO LUFAFA A3394, ROUTE. RETURN TO IXOPO IS THE SAME ROUTE.	
12.7	22069U22069U00	051097 - IXOPO TO MADZIKANE				
	P122 ROAD AND PASSENGERS), I	6KM INTO P46 ROAD TO P8-3 ROAI	D TURN LEFT FROM P89 ROA MADZIKANE LOCATION. PIC	AD INT	P231 ROAD ABOUT 30KM ON THE P231 ROAD TURN LEFT INTO TO CREIGHTON VILLAGE (PICKING AND DROPPING OF AND DROPPING PASSNGERS ALONG THE ROUTE: RETURN TO	
12.8	22069U22069U00	051098 - IXOPO TO MAHEHLE				
	ROAD AFTER AB PASSENGERS A	OUT 8KM ON P122 TURN LEFT INTO ONG THE ROUTE. RETURN TO IXC	D D380 ROAD 3KM TURN RIG PO USING THE SAME ROUT	HT IN) P23?1 ROADAMD AFTER ABOUT 30KM TURN LEFT INTO P122 TO D724 ROAD TO MAHEHLE. PICKING ND DROPPING OF	
12.9		051099 - IXOPO TO EMAZABEKWEN				
	ROAD ABOUT 8K IXOPO USING TH	M TURN RIGHT INTO A2350 ROAD (E SAME ROUTE.			RGHT INTO P222 ROAD ABOUT 20KM TURN RIGHT INTO P112 G AND DROPPING PASSENGERS ALONG THE ROUTE. RETUN TO	
12.10		051100 - IXOPO TO NOKWEJA				
	10KM AND TURN PASSENGERS A	LEFT INTO P112 ROAD, PROCEED ONG THE ROUTE. RETURN TO IXC	ABOUT 10KM AND TURN LE	FT IN	T 3KM TO THE P5 ROAD TURN RIGHT AND PROCEED ABOUT TO D310 AND D309 ROAD TO NOKWEJA. PICKING AND DROPPING	
12.11		051102 - IXOPO TO SANDANEZWE				
	FROM IXOPO TA INTO D818 TO SA	XI RANK, TURN RIGHT INTO P312 R NDANEZWE FARM. NO PICKING AI	OAD AND TURN LEFT INTO I ND DROPPING PASSENGERS	P23-1 I S Alon	ROAD ABOUT 40KM TURN RIGHT INTO D308 AND 5KM TURN LEFT NG THE ROUTE. RETURN TO IXOPO USING THE SAME ROUTE.	
12.12	FROM IXOPO TA	EPTONE STREET AND NELSON ST			ROSSING UMKOMAAS RIVER BRIDGE INTO RICHMOND AND ND DROPPING PASSENGERS ALONG THE ROUTE. RETURN TO	
12.13	22069U2206LS10	051133 - IXOPO TAXI RANK TO DUF	RBAN.			
	THORNVILLE INT LEFT INTO WEST	O DURBAN ROAD, INTO N3, PASS STREET, LEFT INTO BROOK STRE	FOLLGATE, INTO OLD DUTCH	ROA	CROSSING UMKOMAAS RIVER BRIDGE; PASS RICHMOND, .D, LEFT INTO MARKET STREET, PASS BEREA RAILWAY STATION, ID RETURN ALONG FORWARD ROUTE IN REVERSE.	
12.14	22069U3202D410	051093 - IXOPO TO UMZIMKULU				
					408 ROAD AND TURN RIGHT INTO P5-1 ROAD AND PROCEED AND ALONG THE ROUTE. RETURN ROUTE TO IXOPO USING THE SAME	

ð		transport		GAZETTE		
4	A COLORED E COLOR	Transport Province of KwaZulu-Natal		REGION: ALL		
1)	Application Nur	nber: APP0150609	2)	Gazette Number: LGKZNG46-2023-FEB		
3)	Applicant: LRC ID NO. 7510200 Association: FF		4)	Applicant Address: P.O. BOX 16 INCHANGA KWA-ZULU NATAL 3670		
5)	Existing Licenc ID NO. NOT APP	e Holder: NOT APPLICABLE PLICABLE	6)	Existing Licence Holder Address: NOT APPLICABLE		
7)	Type of applica	tion: NEW OPERATING LICENCE	8)	Operating Licence Number: NOTAVAILABLE		
9)	Vehicle Type: N	IINIBUS	, 10)	1 X 15 (SEATED) + 0 (STANDING)		
11)	Region: DURBA	N WEST				
12.1	1.PASSENGERS 2.ON THE INBOI N3 OR M13, UN 3.ON THE RETU 4.ENTRY OR RA SUPPLIED TO T 5.WITHOUT HAV ACT 22 OF 2000 BE SUPPLIED T	JND TRIP TO DURBAN, PINETOWN AND PIETERMARITZB TIL REACHING THE DESTINATION TAXI RANK. RN TRIP TO FREDVILLE, NO PASSENGERS MAY BE SET NKING ON PRIVATE PROPERTY IS NOT PERMITTED WIT HE BOARD. VING ENTERED INTO AN AGREEMENT WITH OTHER OPEI THE PICKING UP OR SETTING DOWN OF PASSENGERS O THE BOARD.	URG NO PA DOWN UNTI HOUT WRIT RATORS ON ON SUCH R	TEN PERMISSION OF THE LANDLORD, A COPY OF WHICH MUST BE A COMMON ROUTE, AS CONTEMPLATED BY SECTION 88(2)(B) OF COUTE IS NOT PERMITTED. A COPY OF SUCH AGREEMENT MUST		
	 6.AT RANKS, WHETHER ON – STREET OR OFF – STREET, ONLY THE TAXIS THAT CAN BE ACCOMODATED IN THE DEMARCATED AREA MAY OCCUP? THE RANK, EXCESS VEHICLES MUST HOLD ELSEWHERE AT DESIGNATED HOLDING AREAS. 7.RANK PERMITS OR LETTERS OF AUTHORITY MUST BE PRODUCED IN RESPECT OF ALL RANKS IN MUNICIPAL AREAS, IN PARTICULAR MAJOR TOWNS AND CITIES SUCH AS PINETOWN, PIETERMARITZBURG AND DURBAN. 8.THE ALLOCATION OF ANY ROUTE OR PORTION OF A ROUTE IS SUBJECT TO THE CONDITION THAT IT HAS BEEN APPROVED AND ALLOCATED IN GOOD FAITH AND THAT SUCH ROUTE WILL BE INVALID SHOULD IT TRANSPIRE THAT THE ROUTE OR PORTION THEREOF WILL, OR HAS CAUSED CONFLICT DUE TO IT HAVING BEEN APPROVED BASED ON INCORRECT OR FALSE INFORMATION SUPPLIED TO THE BOARD OR AS A RESULT OF AN ERROR. IN SUCH INSTANCE THE OPERATING LICENCE MUST BE RETURNED TO THE BOARD FOR CORRECTION. 9.PICKING UP OR SETTING DOWN OF PASSENGERS ON THE N3 AND / OR NEAR THE PAVILLION SHOPPING CENTRE IS SPECIFICALLY FORBIDDEN. 					
12.2		0049670 - CHARTER SERVICE				
12.3		LE TAXI ASSOCIATION TO POINTS WITHIN PROVINCE OF 0049318 - FREDVILLE INCHANGA TO DURBAN	KZN ONLY.	NO PICKING UP OR SETTING DOWN OF PASSENGERS EN ROUTE.		
	FROM FREDVILLE TAXI RANK, TURN RIGHT INTO P1-3, TURN LEFT INTO P 245 LEFT INTO N3 AND PROCEED ALONG N3 TOWARDS DURBAN, PASS MARIANHILL TOLL PLAZA, LEFT INTO BEREA ROAD NORTH, DROPPING PASSENGERS, BECOMING OLD DUTCH ROAD, RIGHT INTO MARKET ROAD RIGHT INTO SERVICE ROAD BEHIND ENGLISH MARKET, JOIN UNIVERSITY AVENUE, RIGHT INTO LANCERS ROAD, LEFT INTO WILLS ROAD AND RANK AT APPROVED RANKS FOR WHICH RANK PERMITS HAVE BEEN ISSUED (500/289, 600/609) AND RETURN FROM WILLS ROAD, LEFT INTO LANCERS ROAD, LEFT INTO WARWICK AVENUE, LEFT INTO CANONGATE ROAD, RIGHT TO JOIN N3 AND DRIVE BACK AS PER THE FORWARD ROUTE IN REVERSE.					
12.4	22068T22065P1	0049315 - FREDVILLE INCHANGA TO HAMMARSDALE				
		LE TAXI RANK, TURN RIGHT INTO P1-3, TURN LEFT INTO , TURN LEFT INTO KELLY ROAD AND RANK OUTSIDE BE		RIGHT INTO P385, PROCEED ALONG P385 TOWARDS RETURN ALONG THE SAME ROUTE TO FREDVILLE IN REVERSE.		
12.5				EDDIE HAGAN DRIVE TOWARD CATO RIDGE ABATTOIR AND RANK		
12.6		G THE SAME ROUTE TO FREDVILLE IN REVERSE. 2049314 - FREDVILLE INCHANGA TO PIETERMARITZBURG	3			
	FROM FREDVILLE TAXI RANK, TURN RIGHT INTO P1-3 / R103 PASS RADNOR CALTEX FILLING STATION, CATO RIDGE DROPPING PASSENGERS, RIGHT INTO N3, RIGHT INTO P418, RIGHT INTO P1-3, TURN AROUND AT CAMPERDOWN MAGISTRATE COURT PROCEED ALONG P1, REJOIN N3 AT UMLAAS ROAD TOWARDS PIETERMARITZBURG. FROM THE N3 TURN LEFT INTO OLD GREYTOWN ROAD/ CHURCH STREET, RIGHT INTO EAST STREET, LEFT INTO PIETERMARITZ STREET, RIGHT INTO PINE STREET, RIGHT INTO BERG STREET AND PROCEED TO THE TAXI RANK AT CORNER OF BERG AND RETIEF STREET AND RETURN INTO AND ALONG BERG STREET, RIGHT INTO EAST STREET, LEFT INTO PAND ALONG THE N3 TOWARDS CAMPERDOWN AND FOLLOW THE FORWARD ROUTE IN REVERSE TO FREDVILLE.					
12.7	22068T2206NE1	0049316 - FREDVILLE INCHANGA TO HILLCREST				
	4.1.FROM FREDVILLE TAXI RANK, TURN RIGHT INTO P1-3M, LEFT INTO P245, LEFT INTO N3, LEFT INTO M13, LEFT INTO KASSIER ROAD DROPPING PASSENGERS, RIGHT INTO OLD MAIN ROAD (R103) TOWARDS HILLCREST, LEFT INTO INANDA ROAD (M33), RIGHT INTO HILLCREST TAXI RANK AND RETURN ALONG THE SAME ROUTE TO FREDVILLE IN REVERSE.					
	4.2 FROM FRED DROPPING PAS REVERSE.	VILLE TAXI RANK, TURN LEFT INTO P1-3 PROCEED ALOI SENGERS LEFT INTO INANDA ROAD, RIGHT INTO HILLCI	NG P1-3/ R10 REST TAXI R	33 TOWARDS HILLCREST PASS DRUMMOND, BOTHA'S HILL ANK AND RETURN ALONG THE SAME ROUTE TO FREDVILLE IN		
12.8	22068T2206RK1	0049317 - FREDVILLE INCHANGA TO PINETOWN				
	STORES, KLOO		OLD MAIN	INTO N3, LEFT INTO M13, PASS EMBERTON GILLITS, MAYTIME ROAD, RIGHT INTO ANDERSON ROAD INTO ANDERSON ROAD TAXI		

		transport Department: Transport Province of KwaZulu-Natal		GAZETTE LGKZNG46-2023-FEB REGION: ALL
1)	Application Nun	nber: APP0150610	2)	Gazette Number: LGKZNG46-2023-FEB
3)	Applicant: FS N ID NO. 73110909 Association: MA		4)	Applicant Address: P O BOX 1057 3250
5)	Existing Licence ID NO. NOT APP	e Holder: NOT APPLICABLE PLICABLE	6)	Existing Licence Holder Address: NOT APPLICABLE
7)	Type of applicat	tion: NEW OPERATING LICENCE	8)	Operating Licence Number: NOTAVAILABLE
9)	Vehicle Type: M	IINIBUS	10)	1 X 15 (SEATED) + 0 (STANDING)
11)	Region: UMGUN	IGUNDLOVU		
12.2	PIETERMARITZE LOAD PASSENG 2202C72100H310	3URG, CHURCH STREET, TURN RIGHT TO PIETEI SERS BACK TO MATIMATOLO VIA SAME ROUTE (I 0054928 - RIETVLEI TO PIETERMARITZBURG	RMARITZ STREET TO NO PICKING UP IN G	HROUGH GREYTOWN AND JOIN R33, PASS NEW HANOVER TO D CHURCH STREET TO RANK (KWAMDAPHUNA), OFFLOAD AND REYTOWN). BY CHURCH STREET AND TURN LEFT TO PIETERMARITZ STREET
		CHURCH STREET TO KWAMDAPHUNA RANK WH		
12.3	FROM SHANE V	0054924 - ESHANE TO GREYTOWN IA D1627 AND R74, PASS WELGEGUND GARAGE E VIA SAME ROUTE.	TO GREYTOWN TUP	RN LEFT TO SURGENT STREET OFFLOAD AND LOAD PASSENGERS
12.4	FROM NTEMBIS	0054929 - ENTEMBENI TO GREYTOWN WENI VIA D1327 TO R74 PASS WELGEGUND GAF : RANK OFF LOAD AND LOAD BACK TO MATIMAT		N TURN LEFT TO MATLAND STREET RIGHT INTO SURGENT TE.
12.5	2202C72202C700054930 - MBALANE TO GREYTOWN FROM MBALANE VIA D21 PASS GREYTOWN TURN TO R622 TO GREYTOWN TURN RIGHT TO DURBAN STREET RIGHT INTO BELL STREET LEFT INTO SURGESNT STREET LOAD BACK TO MBALANE VIA SAME ROUTE.			
12.6	2202C72207KA00054926 - MATIMATOLO TO DURBAN FROM MATIMATOLO VIA D1627, TURN LEFT TO R74, PASS WELGEGUND GARAGE THROUGH GREYTOWN, JOIN R33, PASS NEW HANOVER, PASS PIETERMARITZBURG, JOIN N3 AGAIN TO DURBAN, OFFLOAD PASSENGERS TO BEREA STREET AND LOAD BACK TO MATIMATOLO USING THE SAME ROUTE.			
12.7	2202C72207KA00054927 - ESHANE TO KRANSKOP FROM SHANE VIA D1627 PASS AHRENS TURN RIGHT TO R74, TURN LEFT TO KRANSKOP , TURN LEFT TO THE RANK OFFLOAD AND LOAD PASSENGERS BACK TO MATIMATOLO VIA SAME ROUTE.			

		transport Department: Transport Province of KwaZulu-Natal		GAZETTE LGKZNG46-2023-FEB REGION: ALL
1)	Application Nun	nber: APP0150611	2)	Gazette Number: LGKZNG46-2023-FEB
3)	Applicant: T ND ID NO. 91070455 Association: MA		4)	Applicant Address: P O BOX 666 GREYTOWN 3250
5)	Existing Licence ID NO. NOT APP	B Holder: NOT APPLICABLE PLICABLE	6)	Existing Licence Holder Address: NOT APPLICABLE
7)	Type of applicat	ion: NEW OPERATING LICENCE	8)	Operating Licence Number: NOTAVAILABLE
9)	Vehicle Type: M	INIBUS	10)	1 X 15 (SEATED) + 0 (STANDING)
11)	Region: UMGUN	IGUNDLOVU		
12.1	FROM MATIMAT PIETERMARITZE LOAD PASSENG 2202C72100H310	JURG, CHURCH STREET, TURN RIGHT TO PIETERI ERS BACK TO MATIMATOLO VIA SAME ROUTE (NO 2054928 - RIETVLEI TO PIETERMARITZBURG	GUND GARAGE, T MARITZ STREET TO PICKING UP IN G	HROUGH GREYTOWN AND JOIN R33, PASS NEW HANOVER TO O CHURCH STREET TO RANK (KWAMDAPHUNA), OFFLOAD AND REYTOWN).
	AND AGAIN TO C	CHURCH STREET TO KWAMDAPHUNA RANK WHEP		
12.3	FROM SHANE VI	0054924 - ESHANE TO GREYTOWN IA D1627 AND R74, PASS WELGEGUND GARAGE T E VIA SAME ROUTE.	O GREYTOWN TUP	RN LEFT TO SURGENT STREET OFFLOAD AND LOAD PASSENGERS
12.4	FROM NTEMBIS	0054929 - ENTEMBENI TO GREYTOWN WENI VIA D1327 TO R74 PASS WELGEGUND GARA RANK OFF LOAD AND LOAD BACK TO MATIMATO		N TURN LEFT TO MATLAND STREET RIGHT INTO SURGENT TE.
12.5		0054930 - MBALANE TO GREYTOWN		
		VIA D21 PASS GREYTOWN TURN TO R622 TO GR REET LOAD BACK TO MBALANE VIA SAME ROUTE.	EYTOWN TURN RI	GHT TO DURBAN STREET RIGHT INTO BELL STREET LEFT INTO
12.6	2202C72207KA00	0054926 - MATIMATOLO TO DURBAN		
				ROUGH GREYTOWN, JOIN R33, PASS NEW HANOVER, PASS EA STREET AND LOAD BACK TO MATIMATOLO USING THE SAME
12.7	2202C72207KA00	0054927 - ESHANE TO KRANSKOP		
		A D1627 PASS AHRENS TURN RIGHT TO R74, TUR ACK TO MATIMATOLO VIA SAME ROUTE.	N LEFT TO KRANS	SKOP , TURN LEFT TO THE RANK OFFLOAD AND LOAD

		transport Department: Transport Province of KwaZulu-Natal		GAZETTE LGKZNG46-2023-FEB REGION: ALL
1)	Application Nun	nber: APP0150613	2)	Gazette Number: LGKZNG46-2023-FEB
3)	Applicant: P ZO ID NO. 90120353 Association: MA		4)	Applicant Address: P O BOX 1077 GREYTOWN 3250
5)	Existing Licence ID NO. NOT APP	e Holder: NOT APPLICABLE PLICABLE	6)	Existing Licence Holder Address: NOT APPLICABLE
7)	Type of applicat	tion: NEW OPERATING LICENCE	8)	Operating Licence Number: NOTAVAILABLE
9)	Vehicle Type: M	IINIBUS	10)	1 X 15 (SEATED) + 0 (STANDING)
11)	Region: UMGUN	NGUNDLOVU		
12.2	I 2202C72100H310054925 - 2. MATIMATOLO TO PIETERMARITZBURG FROM MATIMATOLO VIA D1627, TURN LEFT TO R74, PASS WELGEGUND GARAGE, THROUGH GREYTOWN AND JOIN R33, PASS NEW HANOVER TO PIETERMARITZBURG, CHURCH STREET, TURN RIGHT TO PIETERMARITZ STREET TO CHURCH STREET TO RANK (KWAMDAPHUNA), OFFLOAD AND LOAD PASSENGERS BACK TO MATIMATOLO VIA SAME ROUTE (NO PICKING UP IN GREYTOWN). 2 2202C72100H310054928 - RIETVLEI TO PIETERMARITZBURG			
		I TAXI RANK VIA R74, PASS HOWICK TO N3 TO PIETERM. CHURCH STREET TO KWAMDAPHUNA RANK WHERE WE		BY CHURCH STREET AND TURN LEFT TO PIETERMARITZ STREET ND LOAD PASSENGERS BACK TO RIETVLEI.
12.3	FROM SHANE V	0054924 - ESHANE TO GREYTOWN IA D1627 AND R74, PASS WELGEGUND GARAGE TO GRE E VIA SAME ROUTE.	EYTOWN TUP	RN LEFT TO SURGENT STREET OFFLOAD AND LOAD PASSENGERS
12.4	FROM NTEMBIS	0054929 - ENTEMBENI TO GREYTOWN WENI VIA D1327 TO R74 PASS WELGEGUND GARAGE TO FRANK OFF LOAD AND LOAD BACK TO MATIMATOLO VIA		N TURN LEFT TO MATLAND STREET RIGHT INTO SURGENT TE.
12.5				
12.6	2202C72207KA0	0054926 - MATIMATOLO TO DURBAN		
				ROUGH GREYTOWN, JOIN R33, PASS NEW HANOVER, PASS EA STREET AND LOAD BACK TO MATIMATOLO USING THE SAME
12.7	2202C72207KA0	0054927 - ESHANE TO KRANSKOP		
		IA D1627 PASS AHRENS TURN RIGHT TO R74, TURN LEF BACK TO MATIMATOLO VIA SAME ROUTE.	T TO KRANS	KOP , TURN LEFT TO THE RANK OFFLOAD AND LOAD

		transport Department: Transport Province of KwaZulu-Natal			GAZETTE LGKZNG46-2023-FEB REGION: ALL
1)	Application Nur	nber: APP0150614	2)	(Gazette Number: LGKZNG46-2023-FEB
- /	Applicant: R PA ID NO. 7701025 Association: PII		4) CES	4	Applicant Address: 19 PALM STREET /ERULAM 1339
	Existing Licence ID NO. NOT APP	e Holder: NOT APPLICABLE PLICABLE	6)	E	Sisting Licence Holder Address: NOT APPLICABLE
7)	Type of applicat	tion: NEW OPERATING LICENCE	8)	c	Operating Licence Number: LGKZN1403001659
	Vehicle Type: M	INIBUS TAXI	10)	1	I X 9-16 (SEATED) + 0 (STANDING)
11)	Region: GREAT	ER NORTH			
12.1	2206LS2206LS00	0054209 - UMDLOTI TO DURBAN			
	FROM APPROVED RANK ON M27 (PREVIOUSLY ROAD 96) AT CALTEX GARAGE, M27 TO AN ON-RAMP M4 SOUTH, LEFT M4 SOUTH UMHLANGA ROCKS DRIVE, LIGHTHOUSE ROAD, LEFT TANNAGER WAY, LAGOON DRIVE, LIGHTHOUSE ROAD ON-RAMP M4 SOUTH TO DURBAN, RIGHT ORDINANCE ROAD, BECOMING LEOPOLD STREET, RIGHT WARWICK AVENUE, RIGHT ALICE STREET, RIGHT GREY STREET, PRINCE EDWARD STREET TAXI RANK AND RETURN, LEFT FIELD STREET, RIGHT OLD FORT ROAD, LEFT M4, HENCE ALONG THE SAME WAY IN THE REVERSE DIRECTION.				
12.2	2206LS2206LS00	0054210 - WATERLOO TO DURBAN			
	TO ROAD M27, M		STANGER STREET, RIGHT	INT	D, STIFANOT ROAD 20214, PYTHON ROAD, WOODPECKER ROAD D ORDINANCE ROAD, INTO LEOPOLD STREET, RIGHT INTO RANK.
		MON ROAD 2028, CROCODILE ROAD, P			VISA ROAD, ROAD 20214, STIFANOT ROAD, ROAD 20114, LILLY M4 OFF RAMP SOUTH ALONG M4 TO
	UMHLANGA ROO ROAD M4 SOUT		S DRIVE, BECOMING LIGH	THOL	ISE ROAD, TANNAGER WAY, LAGOON DRIVE, LIGHTHOUSE
	SECOND ALTER	NATIVE.			
	AVENUE, RIGHT	LINK ROAD, RIGHT RODGE ROAD TO M	14 ON-RAMP ALONG M4 INT	O ST	AND TURN AROUND AT THE TAXI RANK ON ARMSTRONG ANGER STREET, RIGHT ORDINANCE ROAD, INTO LEOPOLD , LEFT INTO PRINCE ALFRED STREET TAXI RANK.
	RETURN ROUTE				
12.3	ALONG THE ALT	EDWARD STREET, LEFT INTO FIELD STR ERNATIVES SET OUT ABOVE IN REVER 0054211 - WATERLOO TO VERULAM		RT RC	DAD, LEFT INTO STANGER STREET INTO M4 AND PROCEED
12.5	(A). FROM AN AI ROAD TO M27 A (B). FROM APPR	PPROVED TAXI RANK IN CROCODILE R LONG M27 TO THE TAXI RANK IN IRELA	ND STREET AND RETURN A	ALON 20250), ROAD 2026, LOVISA ROAD, 2028, CROCODILE ROAD, PLUM
	FIRST ALTERNA	TIVE			
	STREET, INTO II	RELAND STREET TAXI RANK AND RETU			LOTUS ROAD, TEMPLE VALLEY, GARLAND STREET, MOSS
	SECOND ALTER				
12.4		ANK PROCEED TO SOUTH RIDGE, WAT 0054212 - WATERLOO TO PHOENIX PLA		M27 ⁻	IU WAIERLOO.
	(A) FROM AN AF ROAD TO M27 T	PROVED TAXI RANK IN CROCODILE RC	AD, BAT ROAD, WOODPEC		ROAD, STIFANAT ROAD 20214, PYTHON ROAD, WOODPECKER PROCEED ALONG PHOENIX HIGHWAY TO PHOENIX PLAZA TAXI
	20113, LEMON F		TREET ON M27 TO M4 ON F	RAMP	LOVISA ROAD 20214, STIFANAT ROAD, ROAD 20114, LILLY ROAD SOUTH TO R79, OTTAWA R102 TO PHOENIX HIGHWAY,
12.5	2206LS2206LS00	0054213 - PIESANG TO KWAMASHU STA	TION		
	MALANDELA RC	AD TO RANK AND RETURN ALONG THE		'ALA	ROAD, LEFT INTO SIBISI ROAD, RIGHT BHEJANE ROAD, RIGHT
12.6		0054214 - PIESANG TO DURBAN			
	TO SOLDIERS W	AY TAXI RANK, RIGHT INTO FIELD STR	EET, LEFT INTO LEOPOLD \$	STRE	
	OFF RAMP WITH	I INANDA ROAD, LEFT M21 INANDA ROA	AD THROUGH SPRINGFIELD	PAR	SS ROAD RIGHT BECOMING R102, M25, RIGHT ALONG N2 TO N2 RK, RIGHT NORTH COAST ROAD, BECOMING UMNGENI ROAD, ICKING UP OF PASSENGERS ALONG UMNGENI ROAD).
	OFF RAMPWITH	M21 AND UMNGENI LEFT M19, INTO UM LEFT INTO LEOPOLD STREET, WARWIC	INGENI M19 CONNAUGHT I	BRID	IS ROAD BECOMING ROAD 102 M25, RIGHT N2 ALONG N2 TO ITS GE, UMNOENI ROAD SOLDIERS WAY TAXI RANK, RIGHT INTO AD TAXI RANK.(NO PICKING UP OF PASSENGERS ALONG

		transport Department: Transport Province of KwaZulu-Natal		GAZETTE LGKZNG46-2023-FEB REGION: ALL
1)	Application Nun	nber: APP0150615	2)	Gazette Number: LGKZNG46-2023-FEB
3)	Applicant: PZ N ID NO. 00041507 Association: MA		4)	Applicant Address: P O BOX 666 GREYTOWN 3250
5)	Existing Licence ID NO. NOT APP	e Holder: NOT APPLICABLE PLICABLE	6)	Existing Licence Holder Address: NOT APPLICABLE
7)	Type of applicat	ion: NEW OPERATING LICENCE	8)	Operating Licence Number: NOTAVAILABLE
9)	Vehicle Type: M	INIBUS	10)	1 X 15 (SEATED) + 0 (STANDING)
11)	Region: UMGUN	IGUNDLOVU		
12.2	 FROM MATIMATOLO VIA D1627, TURN LEFT TO R74, PASS WELGEGUND GARAGE, THROUGH GREYTOWN AND JOIN R33, PASS NEW HANOVER TO PIETERMARITZBURG, CHURCH STREET, TURN RIGHT TO PIETERMARITZ STREET TO CHURCH STREET TO RANK (KWAMDAPHUNA), OFFLOAD AND LOAD PASSENGERS BACK TO MATIMATOLO VIA SAME ROUTE (NO PICKING UP IN GREYTOWN). 2 2202C72100H310054928 - RIETVLEI TO PIETERMARITZBURG FROM RIET VLEI TAXI RANK VIA R74, PASS HOWICK TO N3 TO PIETERMARITZBURG, BY CHURCH STREET AND TURN LEFT TO PIETERMARITZ STREET 			
12.3	2202C72202C70	CHURCH STREET TO KWAMDAPHUNA RANK WHERE V 0054924 - ESHANE TO GREYTOWN IA D1627 AND R74, PASS WELGEGUND GARAGE TO GI E VIA SAME ROUTE.		RN LEFT TO SURGENT STREET OFFLOAD AND LOAD PASSENGERS
12.4	FROM NTEMBIS	0054929 - ENTEMBENI TO GREYTOWN WENI VIA D1327 TO R74 PASS WELGEGUND GARAGE RANK OFF LOAD AND LOAD BACK TO MATIMATOLO \		N TURN LEFT TO MATLAND STREET RIGHT INTO SURGENT TE.
12.5				
12.6	2202C72207KA00054926 - MATIMATOLO TO DURBAN FROM MATIMATOLO VIA D1627, TURN LEFT TO R74, PASS WELGEGUND GARAGE THROUGH GREYTOWN, JOIN R33, PASS NEW HANOVER, PASS PIETERMARITZBURG, JOIN N3 AGAIN TO DURBAN, OFFLOAD PASSENGERS TO BEREA STREET AND LOAD BACK TO MATIMATOLO USING THE SAME ROUTE.			
12.7	2202C72207KA00054927 - ESHANE TO KRANSKOP FROM SHANE VIA D1627 PASS AHRENS TURN RIGHT TO R74, TURN LEFT TO KRANSKOP , TURN LEFT TO THE RANK OFFLOAD AND LOAD PASSENGERS BACK TO MATIMATOLO VIA SAME ROUTE.			

	transport Department: Transport Province of KwaZulu-Natal		GAZETTE LGKZNG46-2023-FEB REGION: ALL
1)	Application Number: APP0150597	2)	Gazette Number: LGKZNG46-2023-FEB
3)	Applicant: NC ZIQUBU ID NO. 8912015503087 Association: NOT AVAILABLE	4)	Applicant Address: PRIVATE BAG X 310 PAULPIETERSBURG 3180
5)	Existing Licence Holder: NOT APPLICABLE ID NO. NOT APPLICABLE	6)	Existing Licence Holder Address: NOT APPLICABLE
7)	Type of application: NEW OPERATING LICENCE	8)	Operating Licence Number: NOTAVAILABLE
9)	Vehicle Type: MINIBUS	10)	1 X 15 (SEATED) + 0 (STANDING)
11)	Region: UTHUKELA		
12.1	ZIQUBU HOME, NKONKOTHO AREA TO MANTSHINGA PRIMARY S FROM ZIQUBU HOME, NKONKOTHO AREA NEXT TO GROUND CC MYENI HOUSE, THEN CONTINE TO MADONSELA HOUSE AT D SE SECTION AND PICK UP TWO KIDS ZUNGU HOUSE D SECTION TH JUNCTION TO DUMBE TOWN ABOUT 13 KM, THEN TURN LEFT ON	SCHOOL DMMUNITY SECTION ICTION PICK UP FOU IEN JOIN MAIN ROAL N THE T JUNCTION T KIDS THEN PROCEE JRN LEFT ON LOCAT	IR KIDS DRIVE TO PICK UP THREE KIDS KHUMALO HOUSE D D D500 ABOUT 2KM TO R33 ON THE T JUNCTION TURN LEFT ON T O MAARSHORL STREET ABOUT 400METRES TURN LEFT ON D TO MIDDLE STREET ABOUT 100 METRES TURN RIGHT TO MARK FION ROAD ABOUT 2.1 KM THEN JOIN LOCATION ROAD TO

	Depar Transp			GAZETTE LGKZNG46-2023-FEB REGION: ALL
1)	Application Number: APP	0150617	2)	Gazette Number: LGKZNG46-2023-FEB
3)	Applicant: K NGCOBO ID NO. 9305095332080 Association: MATIMATOI	O TAXI ASSOCIATION	4)	Applicant Address: P O BOX 1057 GREYTOWN 3250
5)	Existing Licence Holder: ID NO. NOT APPLICABLE		6)	Existing Licence Holder Address: NOT APPLICABLE
7)	Type of application: NEW	OPERATING LICENCE	8)	Operating Licence Number: NOTAVAILABLE
9)	Vehicle Type: MINIBUS		10)	1 X 15 (SEATED) + 0 (STANDING)
11)	Region: UMGUNGUNDLC	VU		
12.2	PIETERMARITZBURG, CHU LOAD PASSENGERS BACK		ARITZ STREET TO	HROUGH GREYTOWN AND JOIN R33, PASS NEW HANOVER TO D CHURCH STREET TO RANK (KWAMDAPHUNA), OFFLOAD AND REYTOWN).
				BY CHURCH STREET AND TURN LEFT TO PIETERMARITZ STREET ND LOAD PASSENGERS BACK TO RIETVLEI.
12.3	2202C72202C700054924 - E FROM SHANE VIA D1627 A BACK TO SHANE VIA SAMI	ND R74, PASS WELGEGUND GARAGE TO	GREYTOWN TUP	IN LEFT TO SURGENT STREET OFFLOAD AND LOAD PASSENGERS
12.4	FROM NTEMBISWENI VIA I	ENTEMBENI TO GREYTOWN D1327 TO R74 PASS WELGEGUND GARAG F LOAD AND LOAD BACK TO MATIMATOL		N TURN LEFT TO MATLAND STREET RIGHT INTO SURGENT TE.
12.5				
12.6	2202C72207KA00054926 - MATIMATOLO TO DURBAN FROM MATIMATOLO VIA D1627, TURN LEFT TO R74, PASS WELGEGUND GARAGE THROUGH GREYTOWN, JOIN R33, PASS NEW HANOVER, PASS PIETERMARITZBURG, JOIN N3 AGAIN TO DURBAN, OFFLOAD PASSENGERS TO BEREA STREET AND LOAD BACK TO MATIMATOLO USING THE SAME ROUTE.			
12.7	2202C72207KA00054927 - ESHANE TO KRANSKOP FROM SHANE VIA D1627 PASS AHRENS TURN RIGHT TO R74, TURN LEFT TO KRANSKOP , TURN LEFT TO THE RANK OFFLOAD AND LOAD PASSENGERS BACK TO MATIMATOLO VIA SAME ROUTE.			

		transport Department: Transport Province of KwaZulu-Natal		GAZETTE LGKZNG46-2023-FEB REGION: ALL	
1)	Application Nur	nber: APP0150619	2)	Gazette Number: LGKZNG46-2023-FEB	
3)	Applicant: N KH ID NO. 81080609 Association: PII		4)	Applicant Address: 10 PALMBROOK BROOKDALE PHOENIX 4068	
5)	Existing Licence ID NO. NOT APP	e Holder: NOT APPLICABLE ² LICABLE	6)	Existing Licence Holder Address: NOT APPLICABLE	
7)	Type of applicat	tion: NEW OPERATING LICENCE	8)	Operating Licence Number: LGKZN1403002436	
9)	Vehicle Type: M	IINIBUS TAXI	10)	1 X 9-16 (SEATED) + 0 (STANDING)	
11)	Region: GREAT	ER NORTH			
12.1	2206LS2206LS00	0054209 - UMDLOTI TO DURBAN			
	FROM APPROVED RANK ON M27 (PREVIOUSLY ROAD 96) AT CALTEX GARAGE, M27 TO AN ON-RAMP M4 SOUTH, LEFT M4 SOUTH UMHLANGA ROCKS DRIVE, LIGHTHOUSE ROAD, LEFT TANNAGER WAY, LAGOON DRIVE, LIGHTHOUSE ROAD ON-RAMP M4 SOUTH TO DURBAN, RIGHT ORDINANCE ROAD, BECOMING LEOPOLD STREET, RIGHT WARWICK AVENUE, RIGHT ALICE STREET, RIGHT GREY STREET, PRINCE EDWARD STREET TAXI RANK AND RETURN, LEFT FIELD STREET, RIGHT OLD FORT ROAD, LEFT M4, HENCE ALONG THE SAME WAY IN THE REVERSE DIRECTION.				
12.2	2206LS2206LS00	0054210 - WATERLOO TO DURBAN			
	TO ROAD M27, M	PROVED RANK IN CROCODILE ROAD, BAT ROAD, V 1/24 OFF RAMP SOUTH ALONG M4, INTO STANGER (RIGHT INTO GREY STREET, LEFT INTO PRINCE ED)	STREET, RIGHT I	DAD, STIFANOT ROAD 20214, PYTHON ROAD, WOODPECKER ROAD NTO ORDINANCE ROAD, INTO LEOPOLD STREET, RIGHT INTO AXI RANK.	
		MON ROAD 2028, CROCODILE ROAD, PLUM STREE		LOVISA ROAD, ROAD 20214, STIFANOT ROAD, ROAD 20114, LILLY TO M4 OFF – RAMP SOUTH ALONG M4 TO -	
	UMHLANGA ROO ROAD M4 SOUT		ECOMING LIGHTH	IOUSE ROAD, TANNAGER WAY, LAGOON DRIVE, LIGHTHOUSE	
	SECOND ALTER	NATIVE.			
	M4 OFF-RAMP TO LA LUCIA MALL, LEFT INTO LINK ROAD, LEFT ARMSTRONG AVENUE, AND TURN AROUND AT THE TAXI RANK ON ARMSTRONG AVENUE, RIGHT LINK ROAD, RIGHT RODGE ROAD TO M4 ON-RAMP ALONG M4 INTO STANGER STREET, RIGHT ORDINANCE ROAD, INTO LEOPOLD STREET, RIGHT INTO WARWICK AVENUE, RIGHT ALICE STREET, RIGHT GREY STREET, LEFT INTO PRINCE ALFRED STREET TAXI RANK.				
	RETURN ROUTE	Ξ.			
10.0	ALONG THE ALT	ERNATIVES SET OUT ABOVE IN REVERSE.	INTO OLD FORT	ROAD, LEFT INTO STANGER STREET INTO M4 AND PROCEED	
12.3		0054211 - WATERLOO TO VERULAM			
	ROAD TO M27 A (B). FROM APPR	LONG M27 TO THE TAXI RANK IN IRELAND STREET	AND RETURN AL DAD, TO ROAD 20	250, ROAD 2026, LOVISA ROAD, 2028, CROCODILE ROAD, PLUM	
	FIRST ALTERNA	TIVE			
		THE ROUTES AS SET OUT IN PARAGRAPHS (A) AND RELAND STREET TAXI RANK AND RETURN ALONG T		TO LOTUS ROAD, TEMPLE VALLEY, GARLAND STREET, MOSS E.	
	SECOND ALTER	NATIVE			
		ANK PROCEED TO SOUTH RIDGE, WATERLOO MPA	A WAYBRIDGE, M	27 TO WATERLOO.	
12.4	2206LS2206LS00	0054212 - WATERLOO TO PHOENIX PLAZA			
	ROAD TO M27 T	PROVED TAXI RANK IN CROCODILE ROAD, BAT RO O M4 ON RAMP SOUTH TO R79 OTTAWA R102 TO P JRN ALONG THE SAME ROUTE.	AD, WOODPECK HOENIX HIGHWA	ER ROAD, STIFANAT ROAD 20214, PYTHON ROAD, WOODPECKER Y, PROCEED ALONG PHOENIX HIGHWAY TO PHOENIX PLAZA TAXI	
	20113, LEMON F		127 TO M4 ON RA	6, LOVISA ROAD 20214, STIFANAT ROAD, ROAD 20114, LILLY ROAD MP SOUTH TO R79, OTTAWA R102 TO PHOENIX HIGHWAY, TE.	
12.5	2206LS2206LS00	0054213 - PIESANG TO KWAMASHU STATION			
		I ROAD 108466 (NEW ROAD) LEFT INTO ITHENDELE AD TO RANK AND RETURN ALONG THE SAME ROU		LA ROAD, LEFT INTO SIBISI ROAD, RIGHT BHEJANE ROAD, RIGHT	
12.6		0054214 - PIESANG TO DURBAN			
		AD 108466 (NEW ROAD) LEFT DALMENY ROAD, LEF /AY TAXI RANK, RIGHT INTO FIELD STREET, LEFT IN		ESS ROAD BECOMING ROAD 102 UMNGENI ROAD, SOLDIERS WAY REET TO CENTENARY ROAD RANK.	
	OFF RAMP WITH	I INANDA ROAD, LEFT M21 INANDA ROAD THROUGI	H SPRINGFIELD F	CESS ROAD RIGHT BECOMING R102, M25, RIGHT ALONG N2 TO N2 PARK, RIGHT NORTH COAST ROAD, BECOMING UMNGENI ROAD, D PICKING UP OF PASSENGERS ALONG UMNGENI ROAD).	
	OFF RAMPWITH	M21 AND UMNGENI LEFT M19, INTO UMNGENI M19 LEFT INTO LEOPOLD STREET, WARWICK AVENUE 1	CONNAUGHT BF	ESS ROAD BECOMING ROAD 102 M25, RIGHT N2 ALONG N2 TO ITS RIDGE, UMNGENI ROAD SOLDIERS WAY TAXI RANK, RIGHT INTO ROAD TAXI RANK.(NO PICKING UP OF PASSENGERS ALONG	

		transport Department: Transport Province of KwaZulu-Natal		GAZETTE LGKZNG46-2023-FEB REGION: ALL	
1)	Application Nun	nber: APP0150621	2)	Gazette Number: LGKZNG46-2023-FEB	
3)	Applicant: S NZ ID NO. 88120904 Association: MA		4)	Applicant Address: P BOX 666 GREYTOWN 3250	
5)	Existing Licence ID NO. NOT APP	e Holder: NOT APPLICABLE PLICABLE	6)	Existing Licence Holder Address: NOT APPLICABLE	
7)	Type of applicat	ion: NEW OPERATING LICENCE	8)	Operating Licence Number: NOTAVAILABLE	
9)	Vehicle Type: M	INIBUS	10)	1 X 15 (SEATED) + 0 (STANDING)	
11)	Region: UMGUN	IGUNDLOVU			
12.1	FROM MATIMAT PIETERMARITZE LOAD PASSENG	BURG, CHURCH STREET, TURN RIGHT TO PIETERMAR ERS BACK TO MATIMATOLO VIA SAME ROUTE (NO PIC	ITZ STREET TO	HROUGH GREYTOWN AND JOIN R33, PASS NEW HANOVER TO O CHURCH STREET TO RANK (KWAMDAPHUNA), OFFLOAD AND REYTOWN).	
12.2	FROM RIET VLE	0054928 - RIETVLEI TO PIETERMARITZBURG I TAXI RANK VIA R74, PASS HOWICK TO N3 TO PIETER CHURCH STREET TO KWAMDAPHUNA RANK WHERE V		BY CHURCH STREET AND TURN LEFT TO PIETERMARITZ STREET	
12.3	FROM SHANE V	0054924 - ESHANE TO GREYTOWN IA D1627 AND R74, PASS WELGEGUND GARAGE TO GI E VIA SAME ROUTE.	REYTOWN TUP	RN LEFT TO SURGENT STREET OFFLOAD AND LOAD PASSENGERS	
12.4	FROM NTEMBIS	2054929 - ENTEMBENI TO GREYTOWN WENI VIA D1327 TO R74 PASS WELGEGUND GARAGE RANK OFF LOAD AND LOAD BACK TO MATIMATOLO V		N TURN LEFT TO MATLAND STREET RIGHT INTO SURGENT TE.	
12.5	2202C72202C700054930 - MBALANE TO GREYTOWN FROM MBALANE VIA D21 PASS GREYTOWN TURN TO R622 TO GREYTOWN TURN RIGHT TO DURBAN STREET RIGHT INTO BELL STREET LEFT INTO SURGESNT STREET LOAD BACK TO MBALANE VIA SAME ROUTE.				
12.6	2202C72207KA00054926 - MATIMATOLO TO DURBAN FROM MATIMATOLO VIA D1627, TURN LEFT TO R74, PASS WELGEGUND GARAGE THROUGH GREYTOWN, JOIN R33, PASS NEW HANOVER, PASS PIETERMARITZBURG, JOIN N3 AGAIN TO DURBAN, OFFLOAD PASSENGERS TO BEREA STREET AND LOAD BACK TO MATIMATOLO USING THE SAME ROUTE.				
12.7	2202C72207KA00054927 - ESHANE TO KRANSKOP FROM SHANE VIA D1627 PASS AHRENS TURN RIGHT TO R74, TURN LEFT TO KRANSKOP , TURN LEFT TO THE RANK OFFLOAD AND LOAD PASSENGERS BACK TO MATIMATOLO VIA SAME ROUTE.				

×				0 A 7 7 7 7 7	
		transport		GAZETTE	
1		Department: Transport		LGKZNG46-2023-FEB	
-	Statute Statut	Province of KwaZulu-Natal		REGION: ALL	
1)	Application Nu	nber: APP0150622	2)	Gazette Number: LGKZNG46-2023-FEB	
	Applicant: SMN ID NO. 7207075		4)	Applicant Address: P.O BOX 2011	
		DMEROY TAXI ASSOCIATION		POMERCY 3020	
	Existing Licence ID NO. NOT API	e Holder: NOT APPLICABLE PLICABLE	6)	Existing Licence Holder Address: NOT APPLICABLE	
7)	Type of applica	tion: NEW OPERATING LICENCE	8)	Operating Licence Number: NOTAVAILABLE	
9)	Vehicle Type: N	IINIBUS	10)	1 X 15 (SEATED) + 0 (STANDING)	
11) 12.1	Region: UMZIN	YATHI 0053076 - APPROVED ROUTES POMEROY TAXI ASSO			
	ALTERNATIVE 1 FROM: POMEROV TAXI RANK (SHEPSTONE STREET) TURN RIGHT INTO R33 POMEROY FOLLOW R33 TO HELPMEKAAR, FOLLOW R33 TO WILSON STREET, DUNDEE, FROM WILSON ST TURN LEFT INTO VICTORIA STREET (R68), FROM KOTORIA STREET TURN RIGHT INTO KARL LANDMAN STREET (R68), FROM KARL LANDMAN STREET FOLLOW R68, FROM R68 TURN RIGHT INTO R621, FOLLOW R621 TO HATTINGSPRUIT, FROM HATTINGSPRUIT FOLLOW R621 TO DANNHAUSER, FROM DANNHAUSER FOLLOW R621 TO N11 TURN RIGHT ONTO N11 FOLLOW N11 TO NEWCASTLE, FROM NEWCASTLE TURN LEFT ONTO R34 (MEMEL), FOLLOW R34 TO MEMEL, FOLLOW R621 TO N11 TURN RIGHT ONTO N11 FOLLOW N11 TO NEWCASTLE, FROM NEWCASTLE TURN LEFT ONTO R34 (MEMEL), FOLLOW R34 TO MEMEL, FOLLOW R34 TO VREDE, FOLLOW R34 TO COMELIA (R103), FOLLOW R103 TO VILLERS, FROM VILLERS TURN RIGHT ONTO N3, FOLLOW N3 TO HEIDELBURG, FOLLOW N3 TO JOHANNESBURG, FROM N3 TURN LEFT ONTO M2, FROM M2 OFF- RAMP ONTO SIEMERT ROAD (M31), FROM SIMERT ROAD (M31) FOLLOW INTO END STREET, FROM END STREET OFF RAMP ONTO ANDERSON STREET, FROM ANDERSON STREET TO NUGGET STREET, FROM NUGGET STREET TURN LEFT INTO COMMISSIONER STREET (R24), FROM COMMISSIONER STREET TURN RIGHT INTO RISSIK STREET (M9), FROM RISSIK STREET (M9), TURN RIGHT INTO DEVILLERS STREET, FROM WANDERERS, FROM WANDERERS TURN LEFT INTO NOORD STREET JOHANNESBURG RAILWAY STATION TAXI RANK.				
	RETURN. POMEROY TO JOHANNESBURG. ALTERNATIVE 2 FROM POMEROY TAXI RANK (SHEPSTONE STREET) TURN RIGHT INTO R33 POMEROY, FOLLOW R33 TO HELPMEKAAR, FOLLOW R3 TO WILSON STREET, DUNDEE, FROM WILSON STREET TURN LEFT INTO VICTORIA STREET (R68), FROM VICTORIA STREET TURN RIGHT INTO KARL LANDMAN STREET (R68), FROM KARL LANDMAN STREET FOLLOW R68, FROM R68 TURN RIGHT INTO R621 FOLLOW R621 TO HATTINGSPRUIT, FROM HATTINGSPRUIT FOLLOW R621 TO DANNHAUSER, FROM DANNHAUSER FOLLOW R621 TO N11, TURN RIGHT N11, FOLLOW R621 TO HATTINGSPRUIT, FROM HATTINGSPRUIT FOLLOW R621 TO DANNHAUSER, FROM DANNHAUSER FOLLOW R621 TO N11, TURN RIGHT N11, FOLLOW R621 TO HATTINGSPRUIT, FROM HATTINGSPRUIT FOLLOW R621 TO DANNHAUSER, FROM DANNHAUSER FOLLOW R621 TO N11, TURN RIGHT N11, FOLLOW N11TO NEWCASTLE BYPASS, FROM NEWCASTLE BYPASS FOLLOW N11 TO VOLKSRUS (LAINGSNEK STREET), FROM LAINGSNEK STREET TURN LEFT INTO JOUBERT STREET, FROM JOUBERT STREET TURN RIGHT INTO DAN PIENAAR STREET (R543), FROM DAN PIENAAR STREET TURN RIGHT ONTO R23 FOLLOW F TO STANDERTON (BOTHA STREET), FROM BOTHA STREET TURN LEFT INTO LOMBAARD STREET, FROM LANGBARD STREET TURN LEFT INTO KRO STREET, FROM KROG STREET EXIT STANDERTON ON R23 FOLLOW R23 PAS GREYLINGSTAD, FOLLOW R23 PASS BALFOUR, FOLLOW R23 TO HEILDELBURG, AT HEILDELBURG TURN RIGHT ONTO N3 JOHANNESBURG, FOLLOW N3 TO JOHANNESBURG, FROM N3 TURN LEFT ONTO M2, FROM OFF RAMP ONTO SIEMERT ROAD (M31), FROM SIEMERT ROAD (M31) FOLLOW INTO END STREET				
12.2		00053078 - POMEROY TO TUGELA FERRY.			
12.3	_	Y TAXI (SHEPSTONE STREET) TURN LEFT ONTO R33 10053084 - POMEROY TO DUNDEE	FOLLOW R33 T	O TUGELA FERRY TAXI RANK OFF- LOAD & LOAD AND RETURN	
	DUNDEE, FROM			R33 TO HELPMEKAAR, FOLLOW R33 TO WILSON STREET, FROM VICTORIA STREET (R68) TURN LEFT INTO TAXI RANK OFF	
12.4	LOAD AND LOA		O MACHIJANE R	N LEFT INTO R33, TURN RIGHT P363(EMZWENI) PASS EMSITHA OFF ROAD OFF LOAD AND LOAD, MKHAMU OFF LOAD AND LOAD, TURN E.	
12.5	PASS MOZANE		D AND LOAD, FO	OW R33 PASS BHOVINI TURN LEFT TO P32 OFF LOAD AND LOAD, DLLOW HELPMEKAAR ROAD (P32) AND TURN LEFT P361 PASS RETURN BACK USING THE SAME ROUTE.	
12.6	FROM POMERC	NS115184 - POMEROY TO EMTHALENI IY TAXI RANK TURN LEFT INTO R33, FOLLOW R33 ANI S OFF LOAD AND LOAD, PASS EMTHALENI OFF LOAD		2287, PASS GORDIN OFF LOAD AND LOAD, GO STRAIGHT WITH D RETURN USING THE SAME ROUTE.	
12.7	PICK AND DROF KWAMNYOVU P	P, FOLLOW P281 PASS KWASHANGASE PICK AND DRO	OP, FOLLOW P2	DW R33, TURN RIGHT INTO P281, FOLLOW P281 PASS ESTHUBINI 81 PASS GUNJANE OFF LOAD AND LOAD, FOLLOW P281 PASS A OFF LOAD AND LOAD UP TO EMANGWENI, ESDIBE PICK AND	
12.8	FROM POMERC			R33 THEN TURN RIGHT INTO P281 PASS ESTHUBINI OFFLOAD AND MNYOVU OFFLOAD AND LOAD, PASS EMZWENI PICK AND DROP	
12.9	PASS GWAMAN D1273 FOLLOW	DA PICK AND DROP, PASS MAKHANKANÈ PICK AND E D1273 PASS EMBONGOLWENI PICK AND DROP, PASS	DROP, PASS MQ S ESKHALENI PI	N LEFT INTO R33 FOLLOW R33 TO ROAD FOUR PICK AND DROP, JAWENI PICK AND DROP, PASS CHWAKA THEN TURN LEFT INTO CK AND DROP PASS ESDAKENI PICK AND DROP, PASS ND DROP AND RETURN BACK USING THE SAME ROUTE.	
12.10	GWAMANDA PI	CK AND DROP, PASS MAKHANKANE PICK AND DROP, PASS EMBONGOLWENI PICK AND DROP, PASS ESKH	PASS MQAWEN	N LEFT INTO R33 FOLLOW R33 UP TO ROAD FOUR PICK AND DROP II PICK AND DROP, PASS CHWAKA THEN TURN LEFT INTO D1273 IRN RIGHT TO KWAGXOBANYAWO PICK AND DROP AND RETURN	
12.11	FROM POMERC GWAMANDA PIO		P365 PASS NTII	R33 TO ROUD FOUR PICK AND DROP TURN LEFT INTO P365 LI PICK AND DROP PASS EHAWINI, EMNGENI, EMAZABELA,	
12.12	FROM POMERC AND DROP, PAS PASS EMBONG	SS MAKHANKANE PICK AND DROP, PASS MQAWENI P	ICK AND DROP, D1273 THEN TU	33 TO ROAD FOUR PICK AND DROP, FOLLOW GWAMANDA PICK PASS CHWAKA THEN TURN LEFT INTO D1273 FOLLOW D1273 IRN RIGHT KWADUMA PICK AND DROP PASS OSIZWENI PICK AND RN BACK USING THE SAME ROUTE.	





REGION: ALL

12.13 KZPRERC2802469 - POMEROY TO GREYTOWN FROM GREYTOWN TAXI RANK (SHEPSTONE STREET) TURN LEFT INTO R33 FOLLOW R33 PASS TUGELA FERRY PASS KOPI, PASS KEATES DRIFT, PASS NGOME AND DROP OFF, FOLLOW R33 THEN TURN RIGHT INTO R74, FOLLOW R74 AND TURN LEFT INTO BELL STREET AND TURN LEFT INTO SARGEANT STREET UP TO GREYTOWN TAXI RANK DROP OFF AND PICK UP AND RETURN USING THE SAME ROUTE.

		transport Department: Transport		GAZETTE LGKZNG46-2023-FEB	
	Stall Stall	Province of KwaZulu-Natal		REGION: ALL	
1)	Application Nu	mber: APP0150623	2)	Gazette Number: LGKZNG46-2023-FEB	
3)	Applicant: JL M ID NO. 7503055 Association: KL		4)	Applicant Address: P.O BOX 21 COLENSO 3360	
5)	Existing Licence ID NO. 7601245	e Holder : MB KUBHEKA 329089	6)	Existing Licence Holder Address: P.O BOX 3626 LADYSMITH KWAZULU-NATAL	
	T			3370	
7)	••••••	tion: NORMAL TRANSFER	8)	Operating Licence Number: LGKZN0303001808	
9)	Vehicle Type: M Region: UTHUK		10)	1 X 15 (SEATED) + 0 (STANDING)	
11) 12.1		00051127 - ROSBOOM TO LADYSMITH / LYLEE STREE			
12.1	INBOUND.				
		G SKIETDRIFT OFFLOAD AND LOAD, TURN INTO KLII		G ROSBOOM ROAD AND TURN LEFT INTO R103 OFFLOAD AND TO R103 AND TURN RIGHT INTO N11 AND TURN INTO LYLEE	
	INBOUND.				
	B. FROM INSIMI STREET TAXI R		N LEFT INTO R10	3 OFFLOAD AND LOAD AND TURN RIGHT INTO N11 INTO LYELL	
	OUTBOUND.				
	ROAD AND TUR TURN RIGHT IN	IN RIGHT INTO SKIETDRIFT ROAD AND TURN INTO K	IPOORT, OFFLO	FT INTO LYELL STREET INTO N11 AND TURN LEFT INTO R103 AD AND LOAD ALONG KLIPOORT AND TURN INTO D367 ROAD AND N RIGHT INTO D367 OFFLOAD AND LOAD THEN PROCEED INTO	
12.2	2202DH2202DH	00051141 - CONDITIONS/RESTRICTIONS			
	PASSENGERS I	MAY BE PICKED UP AND/OR SET DOWN ONLY AT DE	SIGNATED TAXI	RANK OR TAXI STOP, WHICH SHALL EXCLUDE BUS STOPS.	
		ND TRIP TO DURBAN, NEWCASTLE, DUNDEE, COLEN IAL OF KLIPRIVER UNTIL REACHING THE DESTINATI		I NO PASSENGERS MAY BE PICKED UP ENROUTE FROM LEAVING	
	ON THE RETUR	N TRIP TO KKLIPRIVER, NO PASSENGERS MAY BE S	ET DOWN UNTIL	REACHING THE MAGISTERIAL DISTRICT OF KLIPRIVER.	
		KING ON PRIVATE PROPERTY IS NOT PERMITTED W BEFORE ISSUE OPERATING LICENCE.	VITHOUT PERMIS	SION OF THE LANDLORD, A COPY OF WHICH MUST BE SUPPLIED	
		, THE PICKING UP OR SETTING DOWN OF PASSENG		COMMON ROUTE, AS CONTEMPLATED BY SECTION 88 (2) (B) OF OUTE IS NOT PERMITTED. A COPY OF SUCH AGREEMENT MUST	
		AT RANKS, WHETHER ON -STREET OR OFF-STREET, ONLY THE TAXIS THAT CAN BE ACCOMMODATED IN THE DEMARCATED AREA MAY OCCUPY THE RANK, EXCESS VEHICLES MUST HOLD ELSEWHERE AT DESIGNATED HOLDING AREAS.			
	RANK PERMITS TOWNS AND CI		IN RESPECT OF	ALL RANKS IN MUNICIPAL ARREARS, IN PARTICULAR MAJOR	
	GOOD FAITH AN CONFLICT DUE	ND THAT SUCH ROUTE WILL BE INVALID SHOULD IT	TRANSPIRE THA ECT OR FALSE I	ONDITION THAT IT HAS BEEN APPROVED AND ALLOCATED IN T THE ROUTE OR PORTION THEREOF WILL, OR HAS CAUSED NFORMATION SUPPLIED TO THE BOARD OR AS A RESULT OF AN E BOARD FOR CORRECTION.	
	THE VEHICLE MUST BE COVERED BY MOTOR VEHICLE INSURANCE AS WELL AS PERSONAL LIABILITY INSURANCE.				

		transport Department: Transport Province of KwaZulu-Natal		GAZETTE LGKZNG46-2023-FEB REGION: ALL
1)	Application Nur	nber: APP0150627	2)	Gazette Number: LGKZNG46-2023-FEB
3)	Applicant: NS M ID NO. 91072555 Association: NH		4)	Applicant Address: PO BOX 10563 RICHARDS BAY 3900
5)	Existing Licence ID NO. 63041409	e Holder: MC SOKHELA 209086	6)	Existing Licence Holder Address: P O BOX 6061 RICHARDSBAY 3900
7)	Type of applicat	tion: NORMAL TRANSFER	8)	Operating Licence Number: LGKZN0703000753
9)	Vehicle Type: M	IINIBUS	10)	1 X 15 (SEATED) + 0 (STANDING)
11)	Region: KING C	ETSHWAYO		
12.1		0052128 - NHLABANE TO MTUBATUBA J TAXI RANK INTO ZM 350, TURN RIGHT TO N2 - R	102 TO MTUBATUB	A TAXI RANK DIRECT AND RETURN.
12.2		0052129 - NHLABANE TO KWAMBONAMBI J TAXI RANK INTO ZM 350, CONTINUE WITH ZM 35	0 AND CROSS N2 F	R102 TO KWA-MBONAMBI TAXI RANK, DIRECT AND RETURN.
12.3	FROM SOKHULU	MEERENSEE, DROP PASSENGERS ONLY, ANGLE		5, JOIN WITH D1559, TURN RIGHT INTO RBM ROAD, CONTINUE JOHN ROSS PARKWAY R34 TO CBD TAXI RANK, RICHARDSBAY,
12.4	FROM SOKHULL	0052131 - NHLABANE TO EMPANGENI J TAXI RANK INTO ZM350, LEFT TO P515, RIGHT T I R34 TO EMPANGENI, A-RANK, DIRECT AND RETI		MEERENSEE, DROP PASSENGERS ONLY, ANGLERS ROD,

		transport Department: Transport Province of KwaZulu-Natal		GAZETTE LGKZNG46-2023-FEB REGION: ALL
1)	Application Nun	nber: APP0150628	2)	Gazette Number: LGKZNG46-2023-FEB
3)	Applicant: MM N ID NO. 86112254 Association: MA		4)	Applicant Address: P549 MATIMATOLO AREA GREYTOWN 3250
5)	Existing Licence ID NO. NOT APP	B Holder: NOT APPLICABLE LICABLE	6)	Existing Licence Holder Address: NOT APPLICABLE
7)	Type of applicat	ion: NEW OPERATING LICENCE	8)	Operating Licence Number: NOTAVAILABLE
9)	Vehicle Type: M	INIBUS	10)	1 X 15 (SEATED) + 0 (STANDING)
11)) Region: UMGUNGUNDLOVU			
12.2	1 2202C72100H310054925 - 2. MATIMATOLO TO PIETERMARITZBURG FROM MATIMATOLO VIA D1627, TURN LEFT TO R74, PASS WELGEGUND GARAGE, THROUGH GREYTOWN AND JOIN R33, PASS NEW HANOVER TO PIETERMARITZBURG, CHURCH STREET, TURN RIGHT TO PIETERMARITZ STREET TO CHURCH STREET TO RANK (KWAMDAPHUNA), OFFLOAD AND LOAD PASSENGERS BACK TO MATIMATOLO VIA SAME ROUTE (NO PICKING UP IN GREYTOWN). 2 2202C72100H310054928 - RIETVLEI TO PIETERMARITZBURG FROM RIET VLEI TAXI RANK VIA R74, PASS HOWICK TO N3 TO PIETERMARITZBURG, BY CHURCH STREET AND TURN LEFT TO PIETERMARITZ STREET AND AGAIN TO CHURCH STREET TO KWAMDAPHUNA RANK WHERE WE OFFLOAD AND LOAD PASSENGERS BACK TO RIETVLEI.			
12.3	FROM SHANE VI	0054924 - ESHANE TO GREYTOWN A D1627 AND R74, PASS WELGEGUND GARAGE T(: VIA SAME ROUTE.	D GREYTOWN TU	RN LEFT TO SURGENT STREET OFFLOAD AND LOAD PASSENGERS
12.4	FROM NTEMBIS	0054929 - ENTEMBENI TO GREYTOWN WENI VIA D1327 TO R74 PASS WELGEGUND GARA RANK OFF LOAD AND LOAD BACK TO MATIMATOI		N TURN LEFT TO MATLAND STREET RIGHT INTO SURGENT TE.
12.5	FROM MBALANE SURGE3NT STR	EET LOAD BACK TO MBALANE VIA SAME ROUTE.	EYTOWN TURN RI	GHT TO DURBAN STREET RIGHT INTO BELL STREET LEFT INTO
12.6	FROM MATIMAT			HROUGH GREYTOWN, JOIN R33, PASS NEW HANOVER, PASS EA STREET AND LOAD BACK TO MATIMATOLO USING THE SAME
12.7	FROM SHANE VI	0054927 - ESHANE TO KRANSKOP A D1627 PASS AHRENS TURN RIGHT TO R74, TUR ACK TO MATIMATOLO VIA SAME ROUTE.	N LEFT TO KRANS	SKOP , TURN LEFT TO THE RANK OFFLOAD AND LOAD

		transport Department: Transport Province of KwaZulu-Natal		GAZETTE LGKZNG46-2023-FEB REGION: ALL
1)	Application Nu	nber: APP0150630	2)	Gazette Number: LGKZNG46-2023-FEB
3)	Applicant: WK I ID NO. 7401245	MLOTSHWA	4)	Applicant Address: P.O BOX 651 LADYSMITH 3370
5)	Existing Licenc ID NO. 5408155	e Holder: SL HADEBE 332083	6)	Existing Licence Holder Address: P O BOX 312 EZAKHENI
				3370
7)		tion: NORMAL TRANSFER	8)	Operating Licence Number: LGKZN0302000152
9)	Vehicle Type: N		10)	1 X 15 (SEATED) + 0 (STANDING)
11) 12.1	Region: UTHUK	ELA 10051129 - UMBULWANE TO LADYSMITH / LYELL STREI		
12.2	LEFT INTO ILLIN TAXI RANK. ALTERNATIVEL' RANK. OUTBOUND FROM TSAKANE INDUSTRIAL AR ALTERNATIVEL' BLUE STREET,	IG ROAD, OFFLOAD AND LOAD AND TURN INTO ALFRE Y, FROM ALFRED STREET TURN LEFT INTO MURCHIS(E TAXI RANK COMMUNITY HALL, TURN LEFT INTO TSA EA IN PIETERS, TURN LEFT INTO BLUE STREET, TURN	ED STREET, TU DN STREET, TU KANE ROAD, T I RIGHT INTO F	TURN RIGHT INTO MADIBA ROAD INTO CEMETRY ROAD, TURN IRN LEFT INTO CRAWSHAW ROAD AND TURN INTO LYLL STREET JRN LEFT INTO KING STREET TURN INTO LYELL STREET TAXI URN LEFT INTO PIETERS, TURN LEFT INTO WESTERN GATE PIETERS TAXI RANK. INTO PIETERS INDISTRIAL AREAS IN PIETERS, TURN LEFT INTO
12.2				RANK OR TAXI STOP, WHICH SHALL EXCLUDE BUS STOPS.
	ON THE INBOUN	ND TRIP TO DURBAN, NEWCASTLE, DUNDEE, COLENS IAL OF KLIPRIVER UNTIL REACHING THE DESTINATION	O, GREYTOWN N RANK.	I NO PASSENGERS MAY BE PICKED UP ENROUTE FROM LEAVING
		KING ON PRIVATE PROPERTY IS NOT PERMITTED WIT BEFORE ISSUE OPERATING LICENCE.	HOUT PERMIS	SION OF THE LANDLORD, A COPY OF WHICH MUST BE SUPPLIED
		, THE PICKING UP OR SETTING DOWN OF PASSENGEI		COMMON ROUTE, AS CONTEMPLATED BY SECTION 88 (2) (B) OF OUTE IS NOT PERMITTED. A COPY OF SUCH AGREEMENT MUST
		THER ON -STREET OR OFF-STREET, ONLY THE TAXIS VEHICLES MUST HOLD ELSEWHERE AT DESIGNATED		ACCOMMODATED IN THE DEMARCATED AREA MAY OCCUPY THE AS.
		RANK PERMITS OR LETTERS OF AUTHORITY MUST BE PRODUCED IN RESPECT OF ALL RANKS IN MUNICIPAL ARREARS, IN PARTICULAR MAJOR TOWNS AND CITIES.		
	GOOD FAITH AN CONFLICT DUE ERROR. IN SUC	ID THAT SUCH ROUTE WILL BE INVALID SHOULD IT TF TO IT HAVING BEEN APPROVED BASED ON INCORRE H INSTANCE THE OPERATING LICENCE MUST BE RET	RANSPIRE THA CT OR FALSE I URNED TO THI	
	THE VEHICLE M	UST BE COVERED BY MOTOR VEHICLE INSURANCE A	S WELL AS PE	RSONAL LIABILITY INSURANCE.

		transport Department: Transport Province of KwaZulu-Natal		GAZETTE LGKZNG46-2023-FEB REGION: ALL
1)	Application Nur	mber: APP0150631	2)	Gazette Number: LGKZNG46-2023-FEB
3)	Applicant: KJ S ID NO. 6202075 Association: OS		4)	Applicant Address: P O BOX 1145 NEWCASTLE
5)	Existing Licenc ID NO. NOT APP	e Holder: NOT APPLICABLE PLICABLE	6)	2940 Existing Licence Holder Address: NOT APPLICABLE
7)	Type of applica	tion: NEW OPERATING LICENCE	8)	Operating Licence Number: LGKZN0103000216
9)	Vehicle Type: N	IINIBUS	-, 10)	1 X 13 (SEATED) + 0 (STANDING)
11)	Region: AMAJU	BA		
12.1	2100F52100M11	0047397 - NEWCASTLE TO DUMBE		
		TLE TAXI RANK, LEFT KIRKLAND RIGHT ALLEN LEFT N11 URG AND RETURN.	LEFT MR48	33 RIGHT R34 LEFT R33 RIGHT DUMBE TAXI RANK IN
12.2	2100F521004R1	0047398 - NEWCASTLE TO VRYHEID		
	FROM NEWCAS RETURN.	TLE TAXI RANK, LEFT INTO KIRKLAND RIGHT ALLEN STF	REET LEFT N	/IR483 RIGHT R34 LEFT R33 LEFT TO R33 VRYHEID TAXI RANK AND
12.3	2202BS2100F50	0047413 - OSIZWENI POST OFFICE TO NEWCASTLE (TER	MINUS STR	EET TAXI RANK)
	STREET, TURN		T INTO N11,	EET, TURN RIGHT INTO OB2 STREET, TURN LEFT INTO OSIZ1 TURN RIGHT INTO ALLEN STREET, LEFT INTO KIRKLAND STREET, .E AND RETURN.
12.4	2100F57100LX1	0047419 - OSIZWENI TO MADADENI		
	FROM OSIZWEN	NI TOWNSHIP ALL UNITS TO MADADENI TOWNSHIP ALL S	SECTIONS A	ND RETURN.
12.5	2100F62100F500	0047424 - MAKHANYA TAXI RANK OA75 TO NEWCASTLE (TERMINUS	STREET)
	INTO ALBERT W		T, LEFT INT	STREET, TURN LEFT OSIZ1, TURN LEFT INTO MR483, TURN RIGHT) HARDING STREET, RIGHT INTO ALLEN STREET, LEFT INTO XI RANK NEWCASTLE AND RETURN.
12.6	2100F62100F500	0047452 - MAKHANYA TAXI RANK TO NEWCASTLE (TERM	IINUS STRE	ET TAXI RANK)
	STREET, TURN	RIGHT INTO OB77 STREET, TURN RIGHT INTO OB2 STRE	EET, TURN I T, TURN LEF	O OA23 STREET, TURN RIGHT INTO OA1 STREET, TURN LEFT OSIZ3 LEFT INTO OSIZ1 STREET, TURN LEFT INTO MR483, TURN RIGHT TI NTO HARDING STREET, RIGHT INTO ALLEN STREET, LEFT INTO XI RANK NEWCASTLE AND RETURN.
12.7	2202BQ2206LS1	0189243 - NEWCASTLE TO DURBAN		
		HEN TURNS LEFT INTO ALICE STREET THEN TURNS LEF		TO ALLEN STREET THEN TURNS RIGHT INTO N11 THEN TURNS ERT STREET THEN TURNS RIGHT INTO UMGENI ROAD DURBAN

		transport Department: Transport Province of KwaZulu-Natal		GAZETTE LGKZNG46-2023-FEB REGION: ALL
1)	Application Nun	nber: APP0150632	2)	Gazette Number: LGKZNG46-2023-FEB
3)	Applicant: MW S ID NO. 75101253 Association: TU		4)	Applicant Address: P.O BOX 141 TUGELA FERRY 3010
5)	Existing Licence ID NO. NOT APP	e Holder: NOT APPLICABLE LICABLE	6)	Existing Licence Holder Address: NOT APPLICABLE
7)	Type of applicat	ion: NEW OPERATING LICENCE	8)	Operating Licence Number: NOTAVAILABLE
9)	Vehicle Type: M	INIBUS	10)	1 X 15 (SEATED) + 0 (STANDING)
11)	Region: UMZINYATHI			
12.1	1 196RCN8500T620 - FROM TUGELA FERRY TAXI RANK, TURN LEFT WITH R33 TO KWA-KOPI, THEN KWAKOPI TURN RIGHT WITH P128 PASS MBANGWENI, OPHATE, OPHATE, THEN TURN LEFT WITH P73 TO R74, THEN TURN RIGHT WITH R74 STRAIGHT TO RETIEF STREET, THEN TURN LEFT WITH RETIEF, TURN LEFT WITH BELL STREET, TURN RIGHT WITH VOORTREKKER STREET TO WEENEN TAXI RANK DROP OFF AND RETURN BACK WITH PASSENCERS USING THE SAME ROUTE.			
12.2	STATION, CARR		ROBOTS, TURN LI	R33 PASS CWAKA, PASS POMEROY, PASS HELPMEKAAR POLICE EFT INTO WILSON STREET, TURN WITH VICTORIA STREET, THEN TH PASSENGERS USING THE SAME ROUTE.
12.3				R33, TURN RIGHT INTO P1272 PASS SIVIVANENI PICK AND DROP, II DROP OFF AND PICK UP AND RETURN USING THE SAME ROUTE
12.4				OSPITAL, PASS NGIDI PICK UP AND DROP OFF PASS CWAKA THEN ENI AND RETURN WITH THE PASSENGERS USING THE SAME
12.5	FROM APPROVE	1052777 - TUGELA FERRY TO PIETERMARITZBURG ED TAXI RANK IN TUGELA FERRY INTO R33 PASS GI JURG TAXI RANK, RETURN ALONG FORWARD ROUT		NEW HANOVER INTO OLD GREYTOWN ROAD INTO
12.6	FROM APPROVE			STLE PASS VOLKSRUST, STANDERTON PASS BALFOUR INTO ND RETURN ALONG THE FORWARD ROUTE IN RESERVE.
12.7		0052780 - TUGELA FERRY TO GREYTOWN ED TAXI RANK IN TUGELA FERRY INTO R33 ROADS,	PASS KEATES DF	RIFT - INTO GREYTOWN TAXI RANK RETURN ALONG THE SAME
12.8		0052781 - TUGELA FERRY TO POMEROY ED TAXI RANK IN TUGELA FERRY INTO R33 AND PR	OCEED TO POME	ROY TAXI RANK, RETURN ALONG THE SAME ROUTE.
12.9	FROM APPROVE			NEW HANOVER INTO OLD GREYTOWN ROAD INTO N3 DROP OFF ND LOAD PASSENGERS, RETURN ALONG THE FORWARD ROUTE

		transport Department: Transport Province of KwaZulu-Natal		GAZETTE LGKZNG46-2023-FEB REGION: ALL
1)	Application Num	nber: APP0150633	2)	Gazette Number: LGKZNG46-2023-FEB
3)	Applicant: MM S ID NO. 77120555 Association: TU		4)	Applicant Address: P.O BOX 141 TUGELA FERRY 3010
5)	Existing Licence ID NO. NOT APP	• Holder: NOT APPLICABLE LICABLE	6)	Existing Licence Holder Address: NOT APPLICABLE
7)	Type of applicat	ion: NEW OPERATING LICENCE	8)	Operating Licence Number: NOTAVAILABLE
9)	Vehicle Type: M	INIBUS	10)	1 X 15 (SEATED) + 0 (STANDING)
11)	Region: UMZINY	ΆΤΗΙ		
12.1	1 196RCN8500T620 - FROM TUGELA FERRY TAXI RANK, TURN LEFT WITH R33 TO KWA-KOPI, THEN KWAKOPI TURN RIGHT WITH P128 PASS MBANGWENI, OPHATE, OPHATE, THEN TURN LEFT WITH P73 TO R74, THEN TURN RIGHT WITH R74 STRAIGHT TO RETIEF STREET, THEN TURN LEFT WITH RETIEF, TURN LEFT WITH BELL STREET, TURN RIGHT WITH VOORTREKKER STREET TO WEENEN TAXI RANK DROP OFF AND RETURN BACK WITH PASSENGERS USING THE SAME ROUTE.			
12.2	STATION, CARR		ROBOTS, TURN LI	R33 PASS CWAKA, PASS POMEROY, PASS HELPMEKAAR POLICE EFT INTO WILSON STREET, TURN WITH VICTORIA STREET, THEN TH PASSENGERS USING THE SAME ROUTE.
12.3				R33, TURN RIGHT INTO P1272 PASS SIVIVANENI PICK AND DROP, II DROP OFF AND PICK UP AND RETURN USING THE SAME ROUTE
12.4				OSPITAL, PASS NGIDI PICK UP AND DROP OFF PASS CWAKA THEN ENI AND RETURN WITH THE PASSENGERS USING THE SAME
12.5	FROM APPROVE	052777 - TUGELA FERRY TO PIETERMARITZBURG D TAXI RANK IN TUGELA FERRY INTO R33 PASS G URG TAXI RANK, RETURN ALONG FORWARD ROU	REYTOWN, PASS	NEW HANOVER INTO OLD GREYTOWN ROAD INTO
12.6	FROM APPROVE			STLE PASS VOLKSRUST, STANDERTON PASS BALFOUR INTO ND RETURN ALONG THE FORWARD ROUTE IN RESERVE.
12.7		0052780 - TUGELA FERRY TO GREYTOWN D TAXI RANK IN TUGELA FERRY INTO R33 ROADS	, PASS KEATES DF	RIFT - INTO GREYTOWN TAXI RANK RETURN ALONG THE SAME
12.8		0052781 - TUGELA FERRY TO POMEROY D TAXI RANK IN TUGELA FERRY INTO R33 AND PR	ROCEED TO POME	ROY TAXI RANK, RETURN ALONG THE SAME ROUTE.
12.9	FROM APPROVE			NEW HANOVER INTO OLD GREYTOWN ROAD INTO N3 DROP OFF ND LOAD PASSENGERS, RETURN ALONG THE FORWARD ROUTE

		transport Department: Transport Province of KwaZulu-Natal		GAZETTE LGKZNG46-2023-FEB REGION: ALL
1)	Application Nur	nber: APP0150637	2)	Gazette Number: LGKZNG46-2023-FEB
3)	Applicant: J PIL ID NO. 7405125 Association: PH		4)	Applicant Address: 100 BRODCROFT CLOSE LONGCROFT PHOENIX 4068
5)	Existing Licenc ID NO. 6911195	e Holder: G GEORGE 105087	6)	Existing Licence Holder Address: 68 ACROPOLIS STREET STAWOOD 4068
7)	Type of applica	tion: NORMAL TRANSFER	8)	Operating Licence Number: LGKZN1403002517
9)	Vehicle Type: N	IINIBUS	, 10)	1 X 15 (SEATED) + 0 (STANDING)
11)	Region: GREAT		- 1	
12.1	FROM PHOENIX PHOENIX HIGH PASSENGERS, I UP PASSENGEF	NAY, PICK UP PASSENGERS, RIGHT TO LONG BURY, PIC LEFT TO FERNHAM DRIE, PICK UP PASSENGERS INTO II	CK UP PASSE NDUSTRIAL F RIGHT TO PI	EFT TO LONGCROFT ROAD, PICK UP PASSENGERS, RIGHT TO ENGERS, CROSS PHOENIX HIGHWAY TO LENHAM DRIVE PICK UP PARK DRIVE PICK UP PASSENGERS LEFT TO HUNSLET DRIVE PICK HOENIX HIGHWAY, PICK UP PASSENGERS TO HILLHEAD DRIVE
12.2	FROM PHOEMIX RIDGECRORT D PASSENGERS, I CENTRE INTO F RISEGATE DRIV	RIVE PICK UP PASSENGERS, RIGHT TO LONGBURRY D LEFT TO EASTBURY DRIVE PICK UP PASSENGERS, RIG 103 LEFT INTO PHOENIX HIGHWAY, LEFT TO GREENBU "E, LEFT TO STONEBRIDGE DRIVE AGAIN, RIGHT TO GR DRIVE, LEFT TO ACARA STREET, LEFT TO STONEBRIDG	RIVE PICK UP HT TO WHITE IRY DRIVE, LE EENBURY DP	IGHT TO PHOENIX HIGHWAY PICK UP PASSENGERS, RIGHT TO PASSENGERS, LEFT TO CROFTBURY DRIVE PICK UP HOUSE SHOPPING CENTRE. FROM WHITE HOUSE SHOPPING EFT TO DALEVIEW DRIVE, LEFT TO STONEBRIDGE DRIVE, LEFT TO RIVE, LEFT TO TOWER ROAD, LEFT TO CARDINAL ROAD, RIGHT TO FT TO PHOENIX HIGHWAY, RIGHT TO PANDORA INTO PHOENIX
12.3	FROM PHOENIX PASSENGERS, I UP PASSENGER INDUTRIAL PAR LEFT TO CRANE	INTO LENHAM DRIVE PICK UP PASSENGERS, LEFT TO V SS AND RETURN AT THE CLINIC, PICK UP PASSENGERS K PICK UP PASSENGERS RIGHT TO PHOENIX HIGHWAY ROOK DRIVE PICK UP PASSENGERS, RIGHT TO ROCKF	GCROFT PIC WHETSTONE , LEFT TO FE PICK UP PA FORD DRIVE,	K UP PASSENGERS, RIGHT TO LONGBURY DRIVE PICK UP DRIVE, PICK UP PASSENGERS, LEFT TO BROOKSTONE DRIVE PICK RNHAM DRIVE PICK UP PASSENGERS, LEFT TO PHOENIX SSENGERS LEFT TO CLAYFIELD DRIVE PICK UP PASSENGERS, LEFT TO REDBURY DRIVE, LEFT TO RUSTON PLACE PICK UP 3 INTO WHITE HOUSE AND RETURN ON THE SAME ROUTE.
12.4	FROM PHOENIX RIGHT TO J G C PASSENGERS UP PASSENGEF ROAD PICK UP ESLEEN CRESC LEFT TO WESTT PASSENGERS F KWAMAMBA ST PICK UP PASSE LEFT TO HEXAM	HAMPION DRIVE PICK UP PASSENGERS, RIGHT TO BRA LEFT TO RUEFORD AVENUE PICK UP PASSENGERS, LE ISS, LEFT TO NORTHCROFT AVENUE PICK UP PASSENG PASSENGERS, RIGHT TO ESLEEN CRESCENT PICK UP F IENT PICK UP PASSENGERS RIGHT TO RUFFLEEN ROAL 14M DRIVE, PICK UP PASSENGERS RIGHT TO HEXHAM RIGHT TO CHIPPENHAM ROAD PICK UP PASSENGERS R ORES ON WESTHAM ROAD, PICK UP PASSENGERS LEF NGERS RIGH TO TOTTENHAM PLACE, PICK UP PASSEN	AISFORD AVE FT TO SUNFO ERS LEFT TO PASSENGERS D PICK UP PA ROAD, PICK I IGHT TO WES T TO HEXHAI IGERS LEFT T FT TO LENHA	STHAM ROAD PICK UP PASSENGERS AND TURN BACK AT M ROAD, PICK UP PASSENGERS LEFT TO BROOKSFERN ROAD, TO HEXHAM, LEFT TO TWICKENHAM PLACE PICK UP PASSENGERS M PICK UP PASSENGERS RIGHT TO JG CHAMPION DRIVE PICK UP
12.5	FROM PHOENIX LEFT TO HANNA PASSENGERS, I DRIVE PICK UP CANEHAVEN DF	AFORD DRIVE PICK UP PASSENGERS, RIGHT TO CANEH LEFT TO PALMVIEW DRIVE PICK UP PASSENGERS, RIGH	ICK UP PASSI IAVEN DRIVE HT TO TRENA SENGERS RIG VE PICK UP P	
12.6	FROM PHOENIX UP PASSENGEF DRIVE PICK UP HANNAFORD DI LEFT TO CARDI- TO TENANCE P/ PASSENGERS, PICK UP PASSE	IS RIGHT TO CHARTFORD DRIVE PCICK UP PASSENGEI PASSENGERS, RIGHT TO ALLENFORD DRIVE PICK UP F RIVE PICK UP PASSENGERS, LEFT TO CANEHAVEN DRIV HAM DRIVE AND RETURN ON CARDHAM DRIVE TO JOIN ARK DRIVE PICK UP PASSENGERS, RIGHT TO CENTRAL RIGHT TO CRESTBROOK DRIVE PICK UP PASSENGERS,	PANDORA RO RS, RIGHT TO PASSENGERS VE PICK UP P CRESTBROC PARK DRIVE , LEFT TO BR NGERS, RIGH	DAD PICK UP PASSENGERS RIGHT TO PHARTHENON STREET PICK O CHARTFORD DRIVE PICK UP PASSENGERS, LEFT TO SUNFORD B, LEFT TO DIPSIDE ROAD PICK UP PASSENGERS, LEFT TO ASSENGERS, INTO BROOKDALE DRIVE PICKUP PASSENGERS 6, M DRIVE, LEFT TO PALMVIEW DRIVE PICKUP PASSENGERS LEFT PICKUP PASSENGERS, RIGHT TOPALMVIEW DRIVE PICKUP OOKDALE DRIVE PICK UP PASSENGERS TO CANEHAVEN DRIVE IT TO PHOENIX HIGHWAY, PICK UP PASSENGERS, LEFT TO NIX PLAZA.
12.7	FROM PHOENIX HIGHWAY PICK RUDMORE DRIV PASSENGERS, I PICK UP PASSE HANNAFORD DF	UP PASSENGERS, LEFT TO STANMORE DRIVE PICK UP /E PICK UP PASSENGERS, LEFT TO FORESTHAVEN DRI/ LEFT TO JG CHAMPION PICK UP PASSENGERS, LEFT TO NGERS, LEFT TO CANEHAVEN DRIVE PICK UP PASSEN	PASSENGER VE PICK UP F CANEHAVE GERS, LEFT	TO PARTHENON PICK UP PASSENGERS, RIGHT TO PHOENIX RS, LEFT TO GROVE END DRIVE PICK UP PASSENGERS, LEFT TO "ASSENGERS, RIGHT TO VIEWHAVEN DRIVE PICK UP N DRIVE PICK UP PASSENGERS, LEFT TO FOREST HAVEN DRIVE TO FOREST HAVEN DRIVE PICK UP PASSENGERS, RIGHT TO PASSENGERS, LEFT TO LONGCROFT, RIGHT TO PANDORA ROAD

		transport Department: Transport Province of KwaZulu-Natal	GAZETTE LGKZNG46-2023-FEB REGION: ALL
12.8	FROM PHOENIX WHITEHOUSE P LEFT TO M27 (JA PHOENIX TO VE FROM PHOENIX PASSENGERS R UP PASSENGERS STREET TAXI RA RETURN ROUTE	CK UP POINT, PICK UP PASSENGERS CONTINUE BU NGCOBO DRIVE) INTO IRELAND STREET VEF RULAM (ALTERNATIVE ROUTE) TAXI RANK NO.86 PICK UP PASSENGERS LEFT T IGHT TO INDUSTRIAL PARK PICK UP PASSENGE S, LEFT TO JG CHAMPION DRIVE PICK UP PASSENGE INK IN VERULAM. STREET TAXI RANK IN VERULAM, INTO M27 (JAB	PCIK UP PASSENGER, TO RANK NO.103 PICK UP PASSENGERS, RIGHT TO TO MT EDGECOMBE PICK UP POINT PICK UP PASSENGERS CONTINUE ON R103, RULAM AND RETURN ON THE SAME ROUTE. O PEGASUS STREET PICK UP PASSENGERS LEFT TO PHOENIX HIGHWAY PCIK UP RS, RIGHT TO FERNHAM DRIVE PICK UP PASSENGERS, LEFT TO LENHAM DRIVE PICK NGERS, LEFT TO R102 (GOPALAL HURBANS) RIGHT TO M27, LEFT RO IRELNAD U NGCOBO) RIGHT TO OLD MAIN ROAD, RIGHT TO PHOENIX PLAZA TAXI RANK IN
12.9	KZPRERC2759790 - PHOENIX TO MT EDGECOMBE FROM PHOENIX TAXI RANK NO.86 IN PHOENIX PLAZA PICK UP PASSENGERS LEFT TO PANDORA STREET PICK UP PASSENGERS LEFT TO PARTHENON PICK UP PASSENGERS RIGHT TO PHOENIX HIGHWAY PICK UP PASSENGERS RIGHT TO R102, LEFT TO SIPHOSETHU ROAD, LEFT TO FLANDERS DRIVE TO FLANDERS MALL IN MT. EDGECOMBE AND RETURN TO PHOENIX PLAZA TAXI RANK NO.86 IN PHOENIX PLAZA ON THE SAME ROUTE.		
12.10	FROM PHOENIX PARTHENON PIC FLANDERS DRIV STREET, LEFT T RANK 39 IN DUR FROM BRAMFISI RANK 57 IN DUR FROM JULIUS N' RANK 250 IN DUI	X UP PASSENGERS, RIGHT TOPHOENIX HIGHW E, INTO M41, RIGHT INTO BRAMFISHER ROAD, L O A B XUMA STREET INTO RANK NO.79 IN DURB. BAN HER ROAD LEFT TO GREY STREET LEFT TO PRII BAN YERERE AVENUE RIGHT TO MARKET ROAD RIGH RBAN HER ROAD INTO DAVID WEBSTER STREET RIGH	ASSENGERS, LEFT TO PANDORA STREET PICK UP PASSENGERS, LEFT TO AY PICK UP PASSENGERS, RIGHT TO R102, LEFT TO SIPHOSETHU ROAD, LEFT TO EFT TO SOLDIERS WAY LEFT TO DENNIS HURLEY STREET, LEFT TO INGCUCE NN. ICE EDWARD STREET TO RANK NO.39 IN DURBAN AND RETURN TO PHOENIX. IT TO JOHANNES NKOSI STREET TO RANK 57 IN DURBAN AND RETURN TO PHOENIX.

		transport Department: Transport Province of KwaZulu-Natal		GAZETTE LGKZNG46-2023-FEB REGION: ALL
1)	Application Nur	nber: APP0150638	2)	Gazette Number: LGKZNG46-2023-FEB
3)	Applicant: M SII ID NO. 72110457 Association: NC	767080	4)	Applicant Address: P O BOX 105 MUDEN 3251
5)	Existing Licence ID NO. NOT APP	e Holder: NOT APPLICABLE [•] LICABLE	6)	Existing Licence Holder Address: NOT APPLICABLE
7)	Type of applicat	tion: NEW OPERATING LICENCE	8)	Operating Licence Number: NOTAVAILABLE
9)	Vehicle Type: M	INIBUS	10)	1 X 15 (SEATED) + 0 (STANDING)
11)	Region: UMGUN	IGUNDLOVU		
12.1	1 KZPRERC2902331 - SCHOLARS AND THEIR PERSONAL EFFECTS: OPHATHE MISSION, MUDEN AREA TO OPHATHE PRIMARY SCHOOL FROM HOME OPHATHE MISSION, MUDEN AREA TO 12515 TURN LEFT, HEAD TO OPHATHE PRIMARY AND COLLECT 3 SCHOLARS, MAKE A U-TURN ON 12515 AND HEAD TO R74, TAKE RIGHT ON R74 TOWARDS CEBOLESIZWE PRIMARYSCHOOL, COLLECT 3 SCHOLARS AND MAKE A U-TURN ON R74, HEAD TOWARDS MUDEN FILLING STATION AND COLLECT 4 SCHOLARS, CONTINUE ON R74 AND COLLECT 5 SCHOLARS NEXT TO MOUNT ERNESTINA COMBINED SCHOOL AND CONTINUE TO GREVTOWN, DROP OFF 2 SCHOLARS, THEN PROCEED TO KAMMALAND SCHOOL NO VOORTREKKER STREET TO GREVTOWN JUNIOR PRIMARY SCHOOL AND DROP OFF 3 SCHOLARS, THEN PROCEED TO KAMMALAND SCHOOL ON VOORTREKKER STREET AND DROP OFF 1 SCHOLAR, PROCEED TO LITTLE ELEPHANT ON VOORTREKKER STREET AND DROP OFF 2 SCHOLARS, A TO WOORTREKKER STREET AND TURN LEFT TO VORK STREET AND TURN RIGHT ON YORK STREET TO GREVTOWN DROON PRIMARY SCHOOL THEN PROCEED ON YORK STREET TO KELLY STREET, TURN RIGHT ON KELLY STREET TO GREVTOWN SCHONDAND DROP OFF 5 SCHOLARS NEXT TO MOUNT ERNESTINA COMBINED SCHOOL, PROCEED TO LITTLE ELEPHANT ON KORT STREET TO GREVTOWN SCHONDANY SCHOOL AND DROP OFF 2 SCHOLARS, FROM OPPOSITE KFC ON BELL STREET TAKE LEFT TO R74, TAKE LEFT ON FT74 TO MUDEN AND DROP OFF 5 SCHOLARS NEXT TO MOUNT ERNESTINA COMBINED SCHOOL, PROCEED ON R74 TO MUDEN FILLING STATION AND DROP OFF 4 SCHOLARS, PROCEED ON R74 TO CEBOLESIZWE PRIMARY SCHOOL AND DROP OF 3 SCHOLARS, MAKE A U-TURN ON R74, TAKE LEFT TO 125L5, PROCEED TO OPHATHE PRIMARY SCHOOL ON 125L5 AND DROP OFF 3 SCHOLARS, MAKE A U-TURN ON 12515, TAKE RIGHT TO HOME.			

		transport Department: Transport Province of KwaZulu-Natal		GAZETTE LGKZNG46-2023-FEB REGION: ALL
1)	Application Nur	nber: APP0150644	2)	Gazette Number: LGKZNG46-2023-FEB
3)	Applicant: DZ Z ID NO. 67081303 Association: IN		4)	Applicant Address: 133 LITCHRICH AVENUE WESTRICH NEWLANDS WEST DURBAN 4037
5)	Existing Licenc ID NO. 6101035	e Holder: JR ZONDI 733088	6)	Existing Licence Holder Address: 1287 WESTRIDGE NEWLANDS WEST KWAZULU-NATAL
	Type of applicat		0)	4037 Operating Licence Number: LGKZN1403002957
7) 9)	Vehicle Type: M		8) 10)	1 X 15 (SEATED) + 0 (STANDING)
9) 11)	Region: GREAT		10)	TX 13 (SEATED) + 0 (STANDING)
12.1	CONGO TO DUP FROM THE STAI TURNING RIGHT TURN LEFT INTT AND PROCEED PROCEED TO C ALTERNATIVEL' UMGENI ROAD, STREET, LEFT II SOLDIER'S WAY WARWICK AVEN RUSSEL STREE RANK, RIGHT IN SOLDIER'S WAY	TING POINT AT EMSTHEBHENI TAXI RANK ON M25 TINTO UN-NAMED ROAD AND PROCEED TO CONG D MR93, ALONG MR93, INTO KWAMASHU HIGHWAY TO SOLDIER'S WAY TAXI RANK), OR (RIGHT INTO L ENTENARY ROAD TAXI RANK), OR (RIGHT INTO A ((LETT INTO ARGYLE ROAD, RIGHT INTO BRICKHILL VTO ORDNANCE ROAD, LEFT INTO SOLDIER'S WAY TAXI RANK), SOLDIER'S WAY, RIGHT INTO QUEEN IUE, INTO CENTENARY ROAD AND PROCEED TO C T, LEFT INTO LEOPOLD SREET, RIGHT INTO WARW TO LEOPOLD STREET, RIGHT INTO WARWICK AVE TAXI RANK.	JMR93, ALONG M D AND RETURN AI (M25), INTO NOR EOPOLD STREET ROAD, INTO POI (, RIGHT INTO QU STREET, INTO RU ENTENARY ROAD ICK AVENUE, INTO NUE, RIGHT INTO	R93 AROUND THE CIRCLE, TURNING RIGHT INTO M27, ALONG M27, LONG THE SAME ROUTE TURNING LEFT INTO M27, ALONG M27, TH COAST ROAD (R12), INTO UMGENI ROAD, (INTO SOLDIER'S WAY , RIGHT INTO WARWICK AVENUE, INTO CENTENARY ROAD, AND NT ROAD, RIGHT INTO BAY TERRACE, RIGHT INTO STANGER EEN STREET, RIGHT INTO FIELD STREET AND PROCEED TO ISSEL STREET, LEFT INTO LEOPOLD STREET, RIGHT INTO TAXI RANK. SOLDIER'S WAY, RIGHT INTO PINE STREET, INTO O CENTENARY ROAD AND PROCEED TO CENTENARY ROAD TAXI ALICE STREET, RIGHT INTO SOLDIER'S WAY AND PROCEED TO
12.2	NAMIBIA TO DU FROM THE STAI POLICE STATIO ROAD TO NAMIE NEWLANDS EXF M21 OFF-RAMP,	RTING POINT AT EMTSHEBHENI TAXI RANK ON M26 N, ALONG NEWLANDS EXPRESS WAY, TURNING IN BIA, CONTINUE ALONG AN UN-NAMED ROAD, TURN RESS WAY, INTO MR93, ALONG MR93, INTO KWAM	5/MR93, ALONG M TO F16 TREE ROA RIGHT INTO F16 IASHU HIGHWAY (SECTION WITH M1	R93 AROUND THE CIRCLE, PROCEED STRAIGHT PASSING INANDA AD, ALONG F16 TREE ROAD, TURNING LEFT INTO AN UN-NAMED TREE ROAD, RIGHT INTO NEWLANDS EXPRESS WAY, ALONG (M25), ALONG M25, TURN RIGHT INTO N2, ALONG N2, LEFT INTO 19 (UMGENI ROAD), LEFT INTO M19, INTO UMGENI ROAD (R102),
12.3	INANDA GLEBE/ TRAFFIC CIRCLI DRIVE, ALONG INTO ITHENDE I	E, INTO NEWLANDS EXPRESS WAY (P138), PASSIN BHEKUZULU DRIVE, TURN LEFT INTO A ROAD LEAI DRIVE PASSING THE FIRST LEFT, TURNING LEFT JL	G INANDA POLICE DING TO NAMIBIA JST BEFORE ETHI	II TAXI RANK ON M25/MR93, ALONG THE M25, PASSING THE STATION-(INTO EMASTEBHISINI OR TURN LEFT INTO BHEKUZULU AND RETURN TURNING TO BHEKUZULU DRIVE OR TURNING LEFT EMBENI BUTCHERY, ALONG THIS ROAD UNTIL THE T-JUNCTION ND PROCEED TO TAXI RANK IN EMTSHEBHENI ON M25/MR93.
12.4	FROM EMTSHEE		IG THE M41, LEFT	SHWAY (M25), ALONG THE M25, LEFT INTO THE N2, ALONG THE N2, INTO AN OFF-RAMP TO UMHLANGA ROCKS DRIVE, LEFT INTO AN APPROVED TAXI RANK ON TANAGER WAY.
12.5	FROM ANY OF T INTO MR93, ALC ALONG THE N3, RIGHT INTO SOI RETURN ROUTE 4.1, FROM CENT REVERSE. 4.2, FROM SOLE IN 4.1 5, FROM ANY OI	INTO OLD DUTCH ROAD ? (LEFT INTO CENTENAR) LDIERS WAY AND PROCEED TO SOLDIERS WAY TA S: ENARY ROAD TAXI RANK RETURN TO WESTERN F DIERS WAY TAXI RANK INTO PINE STREET AND PRO THE ABOVE STARTING POINTS TO DURBAN : VIA NG THE MR93, INTO KWAMASHU HIGHWAY (M25),	NG M25 TURN RIG (ROAD AND PROU XI RANK AND RET REEWAY, M3 ANE DCEED TO THE WI NORTH COAST R() RETURN TO STARTING POINT ALONG THE SAME ROUTE IN ESTERN FREEWAY (N3) AND RETURN TO THE STARTING POINT AS
12.6	FROM EMTSHEI LEFT INTO AN C UMHLANGA ROU RETURN ROUTE UMHLANGA ROU FROM AN APPR UMHLANGA ROU ALTERNATE 1 RIGHT INTO THI (M25), RIGHT IN ALTERNATE 2 UMHLANGA ROU INTO MR93 AND RESTRICTION	IFF-RAMP TO THE M41, RIGHT INTO THE M41, ALON CKS DRIVE, INTO LIGHTHOUSE ROAD, LEFT INTO T E CKS TO EMTSHEBHENI OVED TAXI RANK IN TANAGER WAY, ALONG TANAG CKS DRIVE, E ON-RAMP TO THE M41, ALONG THE M41, LEFT IN TO KWAMASHU HIGHWAY, ALONG M25, INTO MR93 CKS DRIVE, RIGHT INTO BLACKBURN ROAD, RIGHT PROCEED TO EMTSHEBHENI TAXI RANK ON M25/10 WWN OF PASSENGERS ON UMHLANGA ROCKS DRIV	IG THE M41, LEFT ANAGER WAY TO GER WAY, RIGHT I TO THE N2, ALONG , AND PROCEED T INTO NORTH CO. JR93.	INTO LAGOON DRIVE, RIGHT INTO LIGHTHOUSE ROAD, INTO G THE N2, LEFT INTO THE OFF-RAMP TO KWAMASHU HIGHWAY

		transport	0 A 35775
M		transport	GAZETTE
A		Department: Transport	LGKZNG46-2023-FEB
	State - State	Province of KwaZulu-Natal	REGION: ALL
12.7	2206OA21004R0	00049220 - PUTCO DEPORT TO DURBAN VIA	MSHAYAZAFE.
		G RIGHT BEFORE DEPART, PROCEED ALON	25, TURN RIGHT INTO KWAMSHAYAZAFE (OLD CASSIM STORE), PROCEED ALONG THAT G THE NARROW ROAD AND RETURN TURNING RIGHT INTO M25 AND PROCEED AS IN (1.4)
12.8	PUTCO DEPOR MEMEORIAL/KV JUST AFTER TH	VAMAWULA, TURN LEFT INTO A ROAD OPPO IE SPORTS GROUND, CONTINEU PASSING K	BHENI TAXI RANK ON M25/MR93, ALONG M25, PASSING SHEMBE ISITE THE ROAD LEADING TO THE OLD PUTCO DEPORT, ALONG THIS ROAD TURNING LEFT WASAWOTI, AT THE T-JUNCTION TURN RIGHT PROCEEDING UNTIL THE T-JUNCTION THE SPORTS GROUND, TURN LEFT INTO M25.
12.9	FROM EMTSHE AMATIKWE(SS), ALONG N2, LEF	, AND RETURN ALONG M27, TURN LEFT INTO	R93, AROUND THE CIRCLE, PROCEED TURNING RIGHT INTO M27, AND PROCEED TO D MR93, ALONG MR93, INTO KWAMASHU HIGHWAY(M25), ALONG M25, RIGHT INTO N2, T INT INTO INANDA ROAD, ALONG INANDA ROAD, INTO SEA COW LAKE ROAD, RIGHT INTO
12.10	2206OA21004R0	00049210 - NYONI THWELENYE TO DURBAN	
	PROCEED ALON KWAMASHU HIC ROAD, INTO SE	NG ALONG ROAD TO NYONI THWELENYE, AI GHWAY(M25), ALONG M25, RIGHT INTO THE A COW LAKE ROAD, RIGHT INTO NORTH CO	THE CIRCLE, TURNING RIGHT INTO M27, ALONG M27, PASSING HLOLOHOLO AND ND RETURN TO M27, ALONG M27, LEFT INTO MR93, ALONG MR93, INTO MR936, INTO N2, LEFT INTO INANDA ROAD(M21) OFF-RAMP, LEFT INTO INANDA ROAD, ALONG INANDA AST ROAD, INTO UMGENI ROAD AND CONTINUE AS PER (1.4) OR (1.5) BELOW.
12.11	2206OA21004R0	00049213 - EMSTHEBHENI TO DURBAN VIA E	MACHOBENI (INANDA) / GWALA'S HOUSE
	POLICE STATIO		ON M25/MR93, ALONG MR93,AROUND THE CIRCLE, PROCEED STRAIGHT PASSING INANDA , ALONG NEWLANDS EXPRESS WAY, TURNING LEFT INTO DALMENY ROAD, CONTINUE
	RETURN.		
	RETURN ALONO N2,LEFT INTO M INTO NORTH CO	G NEWLANDS EXPRESS WAY, INTO MR93, AI 125 OFF-RAMP, (LEFT INTO M21 (INANDA RO	EXPRESS WAY, PROCEED ALONG NEWLANDS EXPRESS WAY TO GWALA'S HOUSE AND ONG MR93, INTO KWAMASHU HIGHWAY (M25), ALONG M25, RIGHT INTO N2, ALONG AD), ALONG M21, INTO SEA COW LAKE ROAD, RIGHT INTO NORTH COAST ROAD, RIGHT RAMP, TURN LEFT INTO M19 (UMGENI ROAD) INTO UMGENI ROAD (R102), ALONG UMGENI
12.12	2206OA21004R0	00049214 - NGONGWENI TO DURBAN	
	P138, TURING F CONTINUE ALO OFFICE BUILDIN	RIGHT AFTER PASSING EMASTEBHENI, CON ING THE ROAD TURNING RIGHT INTO OLD M NG AND CONTINUE PASSING ZIMELENI STOI	DNG MR93 PASSING THE TRAFFIC CIRCLE INTO NEWLANDA EXPRESS WAY (P138), ALONG TINUE ALONG THE ROADP138, TURNING RIGHT AFTER PASSING EMASTEBHISINI, ACHOBENI ROAD, ALONG OLD MACHOBENI ROAD, TURN LEFT NEAR THE OLD POST RE CONTINUE PASSING VUSUKUKHANYA PRIMARY SCHOOL. AT THE T-JUNCTION WITH M27 DCEED TO EMTSHEBHENI TAXI RANK ON M25/MR93.
12.13	2206LS2206OA0	00049231 - RETURN ROUTES: DURBAN TO IN	ANDA (EMTSHEBHENI TAXI RANK)
		HU HIGHWAY (M25), INTO MR93 AND PROCE	TREET, INTO ALBERT STREET, INTO UMGENI ROAD (R102) INTO NORTH COAST ROAD, ED TO EMTSHEBHENI TAXI RANK AND TO ANY OF THE STARTING POINTS MENTIONED IN
	OR		
			ET, INTO CANNONGATE ROAD INTO THE N3, ALONG THE N3 (WEST BOUND), INTO THE N2, ONG THE M25AND PROCEED AS IN (1.4.) ABOVE IN REVERSE TO THE STARTING POINT.
12.14		00049232 - FROM CENTENARY ROAD TAXI RA	
			T INTO ALBERT STREET INTO UMGENI ROAD, INTO NORTH COAST ROAD, INTO KWAMASHU XI RANK AND TO ANY OF THE STARTING POINTS MENTIONED ON THE FORWARD JOURNEY
	OR		
	BOUND), INTO 1 STARTING.	THE N2 ALONG THE N2, LEFT INTO KWAMAS	TINTO LEOPOLD STREET, INTO CANONGATE ROAD, INTO THE N3 ALONG THE N3 (WEST HU HIGHWAY (M25), ALONG THE M25 AND PROCEED A IN (1.5) ABOVE IN REVERSE TO THE
12.15	FROM ANY OF	10049239 - CENTENARY TO SOLDIERS WAY THE ABOVE STARTING POINTS TO DURBAN: TO NORTH COAST ROAD, INTO UMGENI ROA	VIA NORTH COAST ROAD:INTO MR93,ALONG THE MR93, INTO KWAMASUH HIGHWAY (M25) D AND CONTINUE AS PER (1.4)OR(1.5).
12.16		00049208 - 1. MTSEBHENI TO DURBAN VIA EK	
	FROM EMTSHE ALONG M27 AN ALONG M25, RIG	D PROCEED INTO EKUKHANYENI, RETURN / GHT INTO N2, ALONG THE N2, TURNING LEF	M25/MR93, ALONG MR93, AROUND THA CIRCLE, PROCEED AND TURNING RIGHT INTO M27, ALONG M27, TURNING LEFT INTO MR93, ALONG MR93, INTO KWAMASHU HIGHWAY(M25), T AT THE OFF-RAMP TO M21(INANDA ROAD), LEFT INTO INANDA ROAD, INTO SEA COW INI ROAD AND CONTINUE AS PER(1.4) OR (1.5)BELOW, PICKING UP AND DROPPING OFF EN
12.17	2206OA2206LS0	00049211 - 1.4 MTSHEBHENI TO DURBAN VIA	NGOQOKAZI.
	M27, LEFT INTO ROAD)OFF-RAM	RTING POINT AT EMTSHEBHENI TAXI RANK) MR93/M25, ALONG M25, INTO KWA-MASHU /IP, LEFT INTO M21, INTO SEA COW LAKE RC	ON MR25/MR93,ALONG MR93 AROUND THE CIRCLE, TURNING RIGHT INTO M27, ALONG HIGHWAY(M25), TURN RIGHT INTO N2, ALONG THE N2, TURN LEFT INTO THE M21 (INANDA AD, RIGHT INTO NORTH COAST ROAD, INTO SOLDIER'S WAY AND PROCEED TO SOLDIER'S INTO WARWICK AVENUE, INTO CENTENARY ROAD AND PROCEED TO CENTENARY ROAD

		transport Department: Transport Province of KwaZulu-Natal		GAZETTE LGKZNG46-2023-FEB REGION: ALL
1)	Application Nun	nber: APP0150645	2)	Gazette Number: LGKZNG46-2023-FEB
3)	Applicant: B GC ID NO. 71060455 Association: TH		4)	Applicant Address: 23 CRANE CRESCENT DURBAN KWAZULU-NATAL
5)	Existing Licence ID NO. NOT APF	e Holder: NOT APPLICABLE LICABLE	6)	4051 Existing Licence Holder Address: NOT APPLICABLE
7)	Type of applicat	ion: NEW OPERATING LICENCE	8)	Operating Licence Number: LGKZN1403001160
9)	Vehicle Type: M	INIBUS TAXI	10)	1 X 9-16 (SEATED) + 0 (STANDING)
11)	Region: GREAT	ER NORTH		
12.1	FROM POINT A I TO P98 LOADING PROCEED TO N LOADING TO RE POINT B NTAPH PROCEED THRC	3 AND OFF-LOADING TURN RIGHT TO P713 LOADING TAPHUKA PRIMARY SCHOOL POINT B, FROM NTAPH ACH NDODEMBI PRIMARY SCHOOL AND RETURN TU UKA, TURN LEFT TO D1515 LOADING AND OFF-LOAD DUGH P713 TO REACH P100 NAD TURN LEFT ON P10	3 AND OFF-LOAD IUKA PRIMARY, ⁷ O POINT B NTAP DING, PROCEED 10 LOADING AND	ROBOT TO TODD STREET, LOADING AND OFF-LOADING, PROCEED DING TURNING RIGHT TO D1515 LOADING AND OFF-LOADING, TURN RIGHT TO D1651, TURN RIGHT TO D1649 LOADING AND OFF- HUKA PRIMARY SCHOOL LOADING AND OFF-LOADING, FROM TO REACH P713, TURN RIGHT LOADING AND OFF-LOADING, OFF-LOADING, PROCEED TO REACH POINT C NDWEDWE ING TO REACH POINT A IRELAND STREET TAXI RANK IN VERULAM.
12.2	FROM IRELAND LOADING, TURN RIGHT TO REDC LOADING AND C	RIGHT TO WESTBROOK DRIVE, LOADING AND OFF LIFFE DRIVE LOADING AND OFF-LOADING, TURN LI	-LOADING, PRO	LOADING AND OFF-LOADING, TURN LEFT TO OAKLANDS DRIVE CEED TO FIREWOOD ROAD LOADING AND OFF-LOADING, TURN Y, RIGHT OAK DRIVE, RIGHT REDCLIFFE DRIVE LEFT TO P521 I THE SAME ROUTE LOADING AND OFF-LOADING TO REACH POINT
12.3	FROM IRELAND LOADING AN OF REACH P100 AN	F-LOADING PASS OSINDISWENI HOSPITAL, PROCEE	ED PASS THUMB PROCEED WITH F	DD STREET, LOADING AND OFF-LOADING, PROCEED TO P98 ELA PRIMARY SCHOOL WITH P98 TURN RIGHT D33 PROCEED TO 2100 TO REACH THUBALETHU HIGH SCHOOL, TURN AROUND AT EET TAXI RANK IN VERULAM.
12.4	FROM IRELAND PROCEED TO P		80 AND PROCEEL	OADING AND OFF-LOADING, TURN RIGHT TO SHALMAR ROAD/P79 D TO P239 LOADING AND OFF-LOADING UNTIL YOU REACH THE J TO REACH IRELAND STREET TAXI RANK.

		transport Department: Transport Province of KwaZulu-Natal		GAZETTE LGKZNG46-2023-FEB REGION: ALL
1)	Application Nur	nber: APP0150647	2)	Gazette Number: LGKZNG46-2023-FEB
3)	Applicant: DZ Z ID NO. 67081303 Association: IN		4)	Applicant Address: 133 LITCHRICH AVENUE WESTRICH NEWLANDS WEST DURBAN
5)	Existing Licenc ID NO. 61010357	e Holder: JR ZONDI 733088	6)	4037 Existing Licence Holder Address: 1287 WESTRIDGE NEWLANDS WEST KWAZULU-NATAL
7)	Type of applicat	tion: DECEASED TRANSFER AND NEW OPERATING	8)	4037 Operating Licence Number: LGKZN1403001110
9)	Vehicle Type: M	IINIBUS TAXI	10)	1 X 9-16 (SEATED) + 0 (STANDING)
11)	Region: GREAT	ER NORTH		
12.1	2.1 22060A2206LS00049212 - 1.5 EMTSHEBHENI TO DURBAN VIA CONGO INANDA: CONGO TO DURBAN FROM THE STARTING POINT AT EMSTHEBHENI TAXI RANK ON M25/MR93, ALONG MR93 AROUND THE CIRCLE, TURNING RIGHT INTO M27, ALONG I TURNING RIGHT INTO UN-NAMED ROAD AND PROCEED TO CONGO AND RETURN ALONG THE SAME ROUTE TURNING LEFT INTO M27, ALONG I TURNING RIGHT INTO UN-NAMED ROAD AND PROCEED TO CONGO AND RETURN ALONG THE SAME ROUTE TURNING LEFT INTO M27, ALONG I TURN LEFT INTO MR93, ALONG MR93, INTO KWAMASHU HIGHWAY (M25), INTO NORTH COAST ROAD (R12), INTO UMGENI ROAD,-(INTO SOLDIEF AND PROCEED TO SOLDIER'S WAY TAXI RANK), OR (RIGHT INTO LEOPOLD STREET, RIGHT INTO WARWICK AVENUE, INTO CENTENARY ROAD, PROCEED TO COLTENARY ROAD TAXI RANK). ALTERNATIVELY UMGENI ROAD,-(LEFT INTO ARGYLE ROAD, RIGHT INTO BRICKHILL ROAD, INTO POINT ROAD, RIGHT INTO BAY TERRACE, RIGHT INTO STANGE STREET, LEFT INTO ORDNANCE ROAD, LEFT INTO SOLDIER'S WAY, RIGHT INTO QUEEN STREET, RIGHT INTO FIELD STREET AND PROCEED TO SOLDIER'S WAY TAXI RANK), SOLDIER'S WAY, RIGHT INTO GUEEN STREET, INTO RUSEL STREET, LEFT INTO CENTENARY ROAD AND PROCEED TO CENTENARY ROAD TAXI RANK, SOLDIER'S WAY, RIGHT INTO WARWICK AVENUE, INTO CENTENARY ROAD AND PROCEED TO CENTENARY ROAD AND PROCEED TO CENTENARY ROAD AND PROCEED TO CENTENARY ROAD TAXI RANK, SOLDIER'S WAY, RIGHT INTO PROCEED TO CENTENARY ROAD AND PROCEED TO CENTENARY ROAD TAXI RANK. SOLDIER'S WAY, RIGHT INTO PROCEED TO CENTENARY ROAD TAXI RANK, SOLDIER'S WAY, RIGHT INTO PROCEED TO CENTENARY ROAD AND PROCEED TO CENTENARY ROAD TAXI RANK. SOLDIER'S WAY, RIGHT INTO PROCEED TO CENTENARY ROAD AND PROCEED TO CENTENARY ROAD TAXI RANK. SOLDIER'S WAY, RIGHT INTO PROCEED TO CENTENARY ROAD AND PROCEED TO CENTENARY ROAD RANK. RIGHT INTO LEOPOLD SREET, RIGHT INTO WARWICK AVENUE, RITO CENTENARY ROAD AND PROCEED TO CENTENARY ROAD RANK. RIGHT INTO LEOPOLD STREET, RIGHT INTO WARWICK AVENUE, RITO STREET, RIGHT INTO SOLDIER'S WAY AND PROCEED TO RANK. RI			
12.2	SOLDIER'S WAY TAXI RANK. 2 22060A21004R00049215 - EMTSHEBHENI TO DURBAN VIA NAMIBIA (INANDA): NAMIBIA TO DURBAN FROM THE STARTING POINT AT EMTSHEBHENI TAXI RANK ON M25/MR93, ALONG MR93 AROUND THE CIRCLE, PROCEED STRAIGHT PASSING INAI POLICE STATION, ALONG NEWLANDS EXPRESS WAY, TURNING INTO F16 TREE ROAD, ALONG F16 TREE ROAD, TURNING LEFT INTO AN UN-NAME ROAD TO NAMIBIA, CONTINUE ALONG AN UN-NAMED ROAD, TURN RIGHT INTO F16 TREE ROAD, RIGHT INTO NEWLANDS EXPRESS WAY, ALONG NEWLANDS EXPRESS WAY, INTO MR93, ALONG MR93, INTO KWAMASHU HIGHWAY (M25), ALONG M25, TURN RIGHT INTO N2, ALONG N2, LEFT INT M21 OFF-RAMP, CONTINUE ALONG AN OFF-RAMP TO THE INTERSECTION WITH M19 (UMGENI ROAD), LEFT INTO M19, INTO UMGENI ROAD (R102 ALONG UMGENI ROAD AND CONTINUE AS PER (1.4) 0R (1.5) ABOVE.			AD, ALONG F16 TREE ROAD, TURNING LEFT INTO AN UN-NAMED TREE ROAD, RIGHT INTO NEWLANDS EXPRESS WAY, ALONG (M25), ALONG M25, TURN RIGHT INTO N2, ALONG N2, LEFT INTO
12.3	FROM EMTSHEE		41, LEF1	SHWAY (M25), ALONG THE M25, LEFT INTO THE N2, ALONG THE N2, I INTO AN OFF-RAMP TO UMHLANGA ROCKS DRIVE, LEFT INTO AN APPROVED TAXI RANK ON TANAGER WAY.
12.4		00049220 - PUTCO DEPORT TO DURBAN VIA MSHAYAZAFE.		
	FROM EMTSHEBHENI TAXI RANK ON M25/MR93, ALONG M25, TURN RIGHT INTO KWAMSHAYAZAFE (OLD CASSIM STORE), PROCEED ALONG THAT ROAD, TURNING RIGHT BEFORE DEPART, PROCEED ALONG THE NARROW ROAD AND RETURN TURNING RIGHT INTO M25 AND PROCEED AS IN (1.4 OR (1.5) ABOVE.			(AMSHAYAZAFE (OLD CASSIM STORE), PROCEED ALONG THAT ND RETURN TURNING RIGHT INTO M25 AND PROCEED AS IN (1.4)
12.5	PUTCO DEPORT MEMEORIAL/KW JUST AFTER TH		LEADIN THE T-JI	G TO THE OLD PUTCO DEPORT, ALONG THIS ROAD TURNING LEFT JNCTION TURN RIGHT PROCEEDING UNTIL THE T-JUNCTION
12.6	2206OA21004R0	00049213 - EMSTHEBHENI TO DURBAN VIA EMACHOBENI (INA	NDA) / (GWALA'S HOUSE
	POLICE STATIO			R93,AROUND THE CIRCLE, PROCEED STRAIGHT PASSING INANDA PRESS WAY, TURNING LEFT INTO DALMENY ROAD, CONTINUE
	RETURN.			
	RETURN ALONG N2,LEFT INTO M INTO NORTH CO	G NEWLANDS EXPRESS WAY, INTO MR93, ALONG MR93, INTO 125 OFF-RAMP, (LEFT INTO M21 (INANDA ROAD), ALONG M21,) KWAN , INTO S	ED ALONG NEWLANDS EXPRESS WAY TO GWALA'S HOUSE AND IASHU HIGHWAY (M25), ALONG M25, RIGHT INTO N2, ALONG EA COW LAKE ROAD, RIGHT INTO NORTH COAST ROAD, RIGHT M19 (UMGENI ROAD) INTO UMGENI ROAD (R102), ALONG UMGENI
12.7	2206OA21004R0	00049208 - 1. MTSEBHENI TO DURBAN VIA EKUKHANYENI.		
	ALONG M27 AND ALONG M25, RIC	BHENI TAXI RANK(DESPATCHING POINT)ONM25/MR93, ALON D PROCEED INTO EKUKHANYENI, RETURN ALONG M27, TURI GHT INTO N2, ALONG THE N2, TURNING LEFT AT THE OFF-RÅ	NING LE AMP TO	, AROUND THA CIRCLE, PROCEED AND TURNING RIGHT INTO M27, IFT INTO MR93, ALONG MR93, INTO KWAMASHU HIGHWAY(M25), M21(INANDA ROAD), LEFT INTO INANDA ROAD, INTO SEA COW E AS PER(1.4) OR (1.5)BELOW, PICKING UP AND DROPPING OFF EN



transport

Province of KwaZulu-Natal

12.8 2206OA2206LS00049211 - 1.4 MTSHEBHENI TO DURBAN VIA NGOQOKAZI.

NGOQOKAZI TO DURBAN. FROM THE STARTING POINT AT EMTSHEBHENI TAXI RANK ON MR25/MR93,ALONG MR93 AROUND THE CIRCLE, TURNING RIGHT INTO M27, ALONG M27, LEFT INTO MR93/M25, ALONG M25, INTO KWA-MASHU HIGHWAY(M25), JURN RIGHT INTO N2, ALONG THE N2, TURN LEFT INTO THE M21 (INANDA ROAD)OFF.RAMP, LEFT INTO M21, INTO SEA COW LAKE ROAD, RIGHT INTO NORTH COAST ROAD, INTO SOLDIER'S WAY AND PROCEED TO SOLDIER'S WAY TAXI RANK, OR RIGHT INTO LEOPOLD STREET, RIGHT INTO WARWICK AVENUE, INTO CENTENARY ROAD AND PROCEED TO CENTENARY ROAD TAXI RANK.

GAZETTE

REGION: ALL

LGKZNG46-2023-FEB

	Dep Trar	ansport artment: isport vince of KwaZulu-Natal		GAZETTE LGKZNG46-2023-FEB REGION: ALL
1)	Application Number: A	APP0150648	2)	Gazette Number: LGKZNG46-2023-FEB
3)	Applicant: B GCABAS ID NO. 7106045592084 Association: THUTHU		4)	Applicant Address: 23 CRANE CRESCENT DURBAN KWAZULU-NATAL KWA-ZULU NATAL 4051
5)	Existing Licence Hold ID NO. NOT APPLICAE		6)	Existing Licence Holder Address: NOT APPLICABLE
7)	Type of application: N	EW OPERATING LICENCE	8)	Operating Licence Number: LGKZN1403000704
9)	Vehicle Type: MINIBU	S TAXI	10)	1 X 9-16 (SEATED) + 0 (STANDING)
11)	Region: GREATER NC	RTH		
12.1	FROM POINT A IRELAN TO P98 LOADING AND PROCEED TO NTAPHU LOADING TO REACH N POINT B NTAPHUKA, TI PROCEED THROUGH F	DFF-LOADING TURN RIGHT TO P713 LOADING AN KA PRIMARY SCHOOL POINT B, FROM NTAPHUKA DODEMBI PRIMARY SCHOOL AND RETURN TO PC URN LEFT TO D1515 LOADING AND OFF-LOADING 713 TO REACH P100 NAD TURN LEFT ON P100 LC	D OFF-LOAD A PRIMARY, T DINT B NTAPH G, PROCEED DADING AND	COBOT TO TODD STREET, LOADING AND OFF-LOADING, PROCEED ING TURNING RIGHT TO D1515 LOADING AND OFF-LOADING, TURN RIGHT TO D1651, TURN RIGHT TO D1649 LOADING AND OFF- HUKA PRIMARY SCHOOL LOADING AND OFF-LOADING, FROM TO REACH P713, TURN RIGHT LOADING AND OFF-LOADING, OFF-LOADING, PROCEED TO REACH POINT C NDWEDWE NG TO REACH POINT A IRELAND STREET TAXI RANK IN VERULAM.
12.2	FROM IRELAND STREE LOADING, TURN RIGHT RIGHT TO REDCLIFFE	TO WESTBROOK DRIVE, LOADING AND OFF-LOADING AND OFF-LOADING , TURN LEFT ADING, PROCEED STRAIGHT TO REACH P93 AND	ADING, PROC	LOADING AND OFF-LOADING, TURN LEFT TO OAKLANDS DRIVE SEED TO FIREWOOD ROAD LOADING AND OFF-LOADING, TURN Y, RIGHT OAK DRIVE, RIGHT REDCLIFFE DRIVE LEFT TO P521 THE SAME ROUTE LOADING AND OFF-LOADING TO REACH POINT
12.3	FROM IRELAND STREE LOADING AN OFF-LOAD REACH P100 AND TUR	DING PASS OSINDISWENI HOSPITAL, PROCEED P.	ASS THUMBE CEED WITH P	DD STREET, LOADING AND OFF-LOADING, PROCEED TO P98 ELA PRIMARY SCHOOL WITH P98 TURN RIGHT D33 PROCEED TO 100 TO REACH THUBALETHU HIGH SCHOOL, TURN AROUND AT EET TAXI RANK IN VERULAM.
12.4	FROM IRELAND STREE PROCEED TO P100 LO	' - VERULAM TO HAZELMERE DAM: T TAXI RANK TURN LEFT AT THE ROBOT TO MOS DING AND OFF-LOADING TURN LEFT TO P530 AN RN BACK ON THE SAME ROUTE LOADING AND O	ND PROCEED	OADING AND OFF-LOADING, TURN RIGHT TO SHALMAR ROAD/P79) TO P239 LOADING AND OFF-LOADING UNTIL YOU REACH THE TO REACH IRELAND STREET TAXI RANK.

		transport Department: Transport Province of KwaZulu-Natal		GAZETTE LGKZNG46-2023-FEB REGION: ALL
1)	Application Nun	nber: APP0150650	2)	Gazette Number: LGKZNG46-2023-FEB
3)	Applicant: B GC ID NO. 71060455 Association: TH		4)	Applicant Address: 23 CRANE CRESCENT DURBAN KWAZULU-NATAL KWA-ZULU NATAL 4051
5)	Existing Licence ID NO. NOT APF	e Holder: NOT APPLICABLE LICABLE	6)	Existing Licence Holder Address: NOT APPLICABLE
7)	Type of applicat	ion: NEW OPERATING LICENCE	8)	Operating Licence Number: LGKZN1403001149
9)	Vehicle Type: M	INIBUS TAXI	10)	1 X 9-16 (SEATED) + 0 (STANDING)
11)	Region: GREAT	ERNORTH		
12.1	FROM POINT A I TO P98 LOADING PROCEED TO N LOADING TO RE POINT B NTAPH PROCEED THRC	3 AND OFF-LOADING TURN RIGHT TO P713 LOADING / TAPHUKA PRIMARY SCHOOL POINT B, FROM NTAPHU ACH NDODEMBI PRIMARY SCHOOL AND RETURN TO UKA, TURN LEFT TO D1515 LOADING AND OFF-LOADIN JUGH P713 TO REACH P100 NAD TURN LEFT ON P100	AND OFF-LOAE IKA PRIMARY, POINT B NTAP NG, PROCEED LOADING AND	ROBOT TO TODD STREET, LOADING AND OFF-LOADING, PROCEED DING TURNING RIGHT TO D1515 LOADING AND OFF-LOADING, TURN RIGHT TO D1651, TURN RIGHT TO D1649 LOADING AND OFF- HUKA PRIMARY SCHOOL LOADING AND OFF-LOADING, FROM TO REACH P713, TURN RIGHT LOADING AND OFF-LOADING, OFF-LOADING, PROCEED TO REACH POINT C NDWEDWE ING TO REACH POINT A IRELAND STREET TAXI RANK IN VERULAM.
12.2	FROM IRELAND LOADING, TURN RIGHT TO REDO LOADING AND C	RIGHT TO WESTBROOK DRIVE, LOADING AND OFF-L LIFFE DRIVE LOADING AND OFF-LOADING, TURN LEF	OADING, PRO	LOADING AND OFF-LOADING, TURN LEFT TO OAKLANDS DRIVE CEED TO FIREWOOD ROAD LOADING AND OFF-LOADING, TURN Y, RIGHT OAK DRIVE, RIGHT REDCLIFFE DRIVE LEFT TO P521 I THE SAME ROUTE LOADING AND OFF-LOADING TO REACH POINT
12.3	FROM IRELAND LOADING AN OF REACH P100 AN	F-LOADING PASS OSINDISWENI HOSPITAL, PROCEED	OPASS THUMB	DDD STREET, LOADING AND OFF-LOADING, PROCEED TO P98 ELA PRIMARY SCHOOL WITH P98 TURN RIGHT D33 PROCEED TO P100 TO REACH THUBALETHU HIGH SCHOOL, TURN AROUND AT EET TAXI RANK IN VERULAM.
12.4	FROM IRELAND PROCEED TO P		AND PROCEEL	LOADING AND OFF-LOADING, TURN RIGHT TO SHALMAR ROAD/P79 D TO P239 LOADING AND OFF-LOADING UNTIL YOU REACH THE G TO REACH IRELAND STREET TAXI RANK.

		transport Department: Transport Province of KwaZulu-Natal		GAZETTE LGKZNG46-2023-FEB REGION: ALL
1)	Application Nun	nber: APP0150651	2)	Gazette Number: LGKZNG46-2023-FEB
3)	Applicant: BS M ID NO. 78060807 Association: KV		4)	Applicant Address: P O BOX 955 RICHMOND KWAZULU NATAL 3780
5)	Existing Licence ID NO. 74042856	e Holder: U J MKHIZE 301081	6)	Existing Licence Holder Address: SAME AS RESIDENTIAL 4000
7)	Type of applicat	tion: DECEASED TRANSFER	8)	Operating Licence Number: LGKZN1503000291
9)	Vehicle Type: M	INIBUS	10)	1 X 15 (SEATED) + 0 (STANDING)
11)	Region: DURBA	NWEST		
12.1	2206RK2206RK0	0048105 - KWANDENGEZI TO PINETOWN		
	INTO THE M1, PI	ROCEED INTO AND ALONG RICHMOND ROAD, INTO WESTM	MEAD AND	RICHMOND ROAD (MR518 WHICH BECOMES MR468), TURN LEFT) BACK INTO RICHMOND ROAD, INTO AND ALONG OLD MAIN ROAD, KWANDENGEZI TAXI RANK AND RETURN USING THE SAME ROUTE.
	ROAD, TURN LE SHEPSTONE RC		ROAD, IN ON STREE	
12.2	2206RK21004R0	0048106 - KWANDENGEZI TO DURBAN METRO		
	HIGHWAY IN AN WARWICK AVEN NGEZI TAXI RAN 2.2 FROM KWAN LEFT INTO M1, F WESTERN FREE INTO RUSSEL S	EASTERLY DIRECTION AND PROCEED INTO GRIMSBY RO. IUE, INTO ALICE STREET, LEFT INTO LEOPOLD STREET AN IK GENERALLY ALONG THE SAME ROOUTE IN THE OPPOSI IDENGEZI TAXI RANK IN TOM-TOM ROAD, RIGHT INTO AND PROCEED INTO AND ALONG RICHMOND ROAD TO THE ON- WAY (EAST) INTO OLD DUTCH ROAD, INTO ALICE STREET	AD, INTO ID PROCE ITE DIREC ALONG RAMP TO , INTO SC	ED TO CANNONGATE TAXI RANK, AND RETURN TO KWANDE-

		transport Department: Transport Province of KwaZulu-Natal		GAZETTE LGKZNG46-2023-FEB REGION: ALL
1)	Application Nun	nber: APP0150652	2)	Gazette Number: LGKZNG46-2023-FEB
3)	Applicant: B GC ID NO. 71060455 Association: TH		4)	Applicant Address: 23 CRANE CRESCENT DURBAN KWAZULU-NATAL
5)	Existing Licence ID NO. NOT APF	e Holder: NOT APPLICABLE LICABLE	6)	4051 Existing Licence Holder Address: NOT APPLICABLE
7)	Type of applicat	ion: NEW OPERATING LICENCE	8)	Operating Licence Number: LGKZN1403001166
9)	Vehicle Type: M	INIBUS TAXI	10)	1 X 9-16 (SEATED) + 0 (STANDING)
11)	Region: GREAT	ER NORTH		
12.1	FROM POINT A I TO P98 LOADING PROCEED TO N LOADING TO RE POINT B NTAPH PROCEED THRO	3 AND OFF-LOADING TURN RIGHT TO P713 LOADING TAPHUKA PRIMARY SCHOOL POINT B, FROM NTAPH ACH NDODEMBI PRIMARY SCHOOL AND RETURN TO UKA, TURN LEFT TO D1515 LOADING AND OFF-LOAD DUGH P713 TO REACH P100 NAD TURN LEFT ON P10	AND OFF-LOAD UKA PRIMARY, ⁻ O POINT B NTAP UNG, PROCEED 0 LOADING AND	ROBOT TO TODD STREET, LOADING AND OFF-LOADING, PROCEED NING TURNING RIGHT TO D1515 LOADING AND OFF-LOADING, TURN RIGHT TO D1651, TURN RIGHT TO D1649 LOADING AND OFF- HUKA PRIMARY SCHOOL LOADING AND OFF-LOADING, FROM TO REACH P713, TURN RIGHT LOADING AND OFF-LOADING, OFF-LOADING, PROCEED TO REACH POINT C NDWEDWE ING TO REACH POINT A IRELAND STREET TAXI RANK IN VERULAM.
12.2	FROM IRELAND LOADING, TURN RIGHT TO REDO LOADING AND C	RIGHT TO WESTBROOK DRIVE, LOADING AND OFF LIFFE DRIVE LOADING AND OFF-LOADING, TURN LE	-LOADING, PRO	LOADING AND OFF-LOADING, TURN LEFT TO OAKLANDS DRIVE CEED TO FIREWOOD ROAD LOADING AND OFF-LOADING, TURN Y, RIGHT OAK DRIVE, RIGHT REDCLIFFE DRIVE LEFT TO P521 THE SAME ROUTE LOADING AND OFF-LOADING TO REACH POINT
12.3	FROM IRELAND LOADING AN OF REACH P100 AN	F-LOADING PASS OSINDISWENI HOSPITAL, PROCEE	D PASS THUMB ROCEED WITH F	DDD STREET, LOADING AND OFF-LOADING, PROCEED TO P98 ELA PRIMARY SCHOOL WITH P98 TURN RIGHT D33 PROCEED TO 2100 TO REACH THUBALETHU HIGH SCHOOL, TURN AROUND AT EET TAXI RANK IN VERULAM.
12.4	FROM IRELAND PROCEED TO P		0 AND PROCEED	OADING AND OFF-LOADING, TURN RIGHT TO SHALMAR ROAD/P79 D TO P239 LOADING AND OFF-LOADING UNTIL YOU REACH THE D TO REACH IRELAND STREET TAXI RANK.

		transport Department: Transport Province of KwaZulu-Natal		GAZETTE LGKZNG46-2023-FEB REGION: ALL
1)	Application Nun	nber: APP0150653	2)	Gazette Number: LGKZNG46-2023-FEB
3)	Applicant: DZ Z ID NO. 67081303 Association: IN/		4)	Applicant Address: 133 LITCHRICH AVENUE WESTRICH NEWLANDS WEST DURBAN 4037
5)	Existing Licence ID NO. 61010357	e Holder: JR ZONDI 733088	6)	Existing Licence Holder Address: 1287 WESTRIDGE NEWLANDS WEST KWAZULU-NATAL
7)	Type of applicat	tion: DECEASED TRANSFER AND NEW OPERATING	8)	4037 Operating Licence Number: LGKZN1403000391
9) 11)	Vehicle Type: M Region: GREAT		10)	1 X 9-16 (SEATED) + 0 (STANDING)
12.1	2206OA2206LS0 CONGO TO DUR FROM THE STAF TURNING RIGHT TURN LEFT INTT AND PROCEED PROCEED TO C ALTERNATIVEL' UMGENI ROAD,- STREET, LEFT II SOLDIER'S WAY WARWICK AVEN RUSSEL STREEE RANK. RIGHT IN SOLDIER'S WAY	0049212 - 1.5 EMTSHEBHENI TO DURBAN VIA CONGO INAND IBAN TING POINT AT EMSTHEBHENI TAXI RANK ON M25/MR93, AI INTO UN-NAMED ROAD AND PROCEED TO CONGO AND RE D MR93, ALONG MR93, INTO KWAMASHU HIGHWAY (M25), IN TO SOLDIER'S WAY TAXI RANK), OR (RIGHT INTO LEOPOLD : ENTENARY ROAD TAXI RANK), OR (RIGHT INTO LEOPOLD : (LEFT INTO ARGYLE ROAD, RIGHT INTO BRICKHILL ROAD, IN TTO ORDNANCE ROAD, LEFT INTO SOLDIER'S WAY, RIGHT I TAXI RANK).SOLDIER'S WAY, RIGHT INTO QUEEN STREET, ILE, INTO CENTENARY ROAD AND PROCEED TO CENTENARY T, LEFT INTO LEOPOLD SREET, RIGHT INTO WARWICK AVEN TO LEOPOLD STREET, RIGHT INTO WARWICK AVENUE, RIGI TAXI RANK.	LONG M TURN A TO NOR STREET NTO POI NTO QU INTO RL Y ROAD IUE, INT HT INTO	R93 AROUND THE CIRCLE, TURNING RIGHT INTO M27, ALONG M27, LONG THE SAME ROUTE TURNING LEFT INTO M27, ALONG M27, TH COAST ROAD (R12), INTO UMGENI ROAD,-(INTO SOLDIER'S WAY , RIGHT INTO WARWICK AVENUE, INTO CENTENARY ROAD, AND NT ROAD, RIGHT INTO BAY TERRACE, RIGHT INTO STANGER EEN STREET, RIGHT INTO FIELD STREET AND PROCEED TO ISSEL STREET, LEFT INTO LEOPOLD STREET, RIGHT INTO TAXI RANK. SOLDIER'S WAY, RIGHT INTO PINE STREET, INTO O CENTENARY ROAD AND PROCEED TO CENTENARY ROAD TAXI ALICE STREET, RIGHT INTO SOLDIER'S WAY AND PROCEED TO
12.2	NAMIBIA TO DUI FROM THE STAF POLICE STATIO ROAD TO NAMIE NEWLANDS EXF M21 OFF-RAMP,	RTING POINT AT EMTSHEBHENI TAXI RANK ON M25/MR93, AI N, ALONG NEWLANDS EXPRESS WAY, TURNING INTO F16 TH BIA, CONTINUE ALONG AN UN-NAMED ROAD, TURN RIGHT IN RESS WAY, INTO MR93, ALONG MR93, INTO KWAMASHU HI(LONG M REE ROA ITO F16 GHWAY	R93 AROUND THE CIRCLE, PROCEED STRAIGHT PASSING INANDA AD, ALONG F16 TREE ROAD, TURNING LEFT INTO AN UN-NAMED TREE ROAD, RIGHT INTO NEWLANDS EXPRESS WAY, ALONG (M25), ALONG M25, TURN RIGHT INTO N2, ALONG N2, LEFT INTO 19 (UMGENI ROAD), LEFT INTO M19, INTO UMGENI ROAD (R102),
12.3	INANDA GLEBE/ TRAFFIC CIRCLI DRIVE, ALONG INTO ITHENDE D	BHEKUZULU DRIVE, TURN LEFT INTO A ROAD LEADING TO I DRIVE PASSING THE FIRST LEFT, TURNING LEFT JUST BEFO	A POLICE	NI TAXI RANK ON M25/MR93, ALONG THE M25, PASSING THE STATION-(INTO EMASTEBHISINI OR TURN LEFT INTO BHEKUZULU AND RETURN TURNING TO BHEKUZULU DRIVE OR TURNING LEFT EMBENI BUTCHERY, ALONG THIS ROAD UNTIL THE T-JUNCTION ND PROCEED TO TAXI RANK IN EMTSHEBHENI ON M25/MR93.
12.4	FROM EMTSHEE		41, LEFT	GHWAY (M25), ALONG THE M25, LEFT INTO THE N2, ALONG THE N2, INTO AN OFF-RAMP TO UMHLANGA ROCKS DRIVE, LEFT INTO AN APPROVED TAXI RANK ON TANAGER WAY.
12.5	FROM ANY OF T INTO MR93, ALC ALONG THE N3, RIGHT INTO SOI RETURN ROUTE 4.1. FROM CENT REVVERSE. 4.2. FROM SOLE IN 4.1 5. FROM SOLE INTO MR93, ALC PER(1.4) OR (1.5	INTO OLD DUTCH ROAD ? (LEFT INTO CENTÉNARY ROAD A) DIERS WAY AND PROCEED TO SOLDIERS WAY TAXI RANK / S: ENARY ROAD TAXI RANK RETURN TO WESTERN FREEWAY, DIERS WAY TAXI RANK INTO PINE STREET AND PROCEED TO THE ABOVE STARTING POINTS TO DURBAN : VIA NORTH C ING THE MR93, INTO KWAMASHU HIGHWAY (M25), ALONG M () ABOVE.	JRN RIG ND PRO AND RE ⁻ , M3 ANE) THE W OAST R) RETURN TO STARTING POINT ALONG THE SAME ROUTE IN ESTERN FREEWAY (N3) AND RETURN TO THE STARTING POINT AS
12.6	FROM EMTSHEE LEFT INTO AN C UMHLANGA ROU RETURN ROUTE UMHLANGA ROU FROM AN APPR UMHLANGA ROU ALTERNATE 1 RIGHT INTO THE (M25), RIGHT INT ALTERNATE 2 UMHLANGA ROU INTO MR93 AND RESTRICTION	IFF-RAMP TO THE M41, RIGHT INTO THE M41, ALONG THE M KKS DRIVE, INTO LIGHTHOUSE ROAD, LEFT INTO TANAGER CKS TO EMTSHEBHENI OVED TAXI RANK IN TANAGER WAY, ALONG TANAGER WAY, CKS DRIVE, E ON-RAMP TO THE M41, ALONG THE M41, LEFT INTO THE N TO KWAMASHU HIGHWAY, ALONG M25, INTO MR93, AND PRI CKS DRIVE, RIGHT INTO BLACKBURN ROAD, RIGHT INTO NO PROCEED TO EMTSHEBHENI TAXI RANK ON M25/MR93.	41, LEFT WAY TO , RIGHT 2, ALON OCEED RTH CO	INTO LAGOON DRIVE, RIGHT INTO LIGHTHOUSE ROAD, INTO G THE N2, LEFT INTO THE OFF-RAMP TO KWAMASHU HIGHWAY TO EMTSHEBHENI TAXI RANK ON M25/MR93. AST ROAD, INTO KWAMASHU HIGHWAY (M25), ALONG THE M25,
	NO SETTING DO		LACKBU	RN ROAD ON RETURN LEG, PASSENGERS TO BE DROPPED OFF

		transport		0 A 7FTTF
2 Me		transport	-	GAZETTE
1		Transport		LGKZNG46-2023-FEB
	Statute - State	Province of KwaZulu-Nat	tal	REGION: ALL
12.7	2206OA21004R0	0049220 - PUTCO DEPORT TO DURB	BAN VIA MSHAYAZAFE.	
		GRIGHT BEFORE DEPART, PROCEER	ONG M25, TURN RIGHT INTO KWAMSHAYAZAFE D ALONG THE NARROW ROAD AND RETURN TUF	(OLD CASSIM STORE), PROCEED ALONG THAT RNING RIGHT INTO M25 AND PROCEED AS IN (1.4)
12.8	PUTCO DEPOR MEMEORIAL/KW JUST AFTER TH	/AMAWULA, TURN LEFT INTO A ROA E SPORTS GROUND, CONTINEU PAS	EMTSHEBHENI TAXI RANK ON M25/MR93, ALONG	PUTCO DEPORT, ALONG THIS ROAD TURNING LEFT RIGHT PROCEEDING UNTIL THE T-JUNCTION
12.9	FROM EMTSHEI AMATIKWE(SS), ALONG N2, LEF	AND RETURN ALONG M27, TURN LE	LONG MR93, AROUND THE CIRCLE, PROCEED TU EFT INTO MR93, ALONG MR93, INTO KWAMASHU MP, LEFT INT INTO INANDA ROAD, ALONG INAND	
12.10	2206OA21004R0	0049210 - NYONI THWELENYE TO DU	URBAN	
	PROCEED ALON KWAMASHU HIC ROAD, INTO SE	NG ALONG ROAD TO NYONI THWELE SHWAY(M25), ALONG M25, RIGHT IN A COW LAKE ROAD, RIGHT INTO NO	RTH COAST ROAD, INTO UMGENI ROAD AND CO	NTO MR93, ALONG MR93, INTO MR936, INTO RAMP, LEFT INTO INANDA ROAD, ALONG INANDA NTINUE AS PER (1.4) OR (1.5) BELOW.
12.11			AN VIA EMACHOBENI (INANDA) / GWALA'S HOUSE	
	POLICE STATIO		(I RANK ON M25/MR93, ALONG MR93,AROUND TH Y(D138), ALONG NEWLANDS EXPRESS WAY, TUI	IE CIRCLE, PROCEED STRAIGHT PASSING INANDA RNING LEFT INTO DALMENY ROAD, CONTINUE
	RETURN.			
	RETURN ALONO N2,LEFT INTO M INTO NORTH CO	S NEWLANDS EXPRESS WAY, INTO M 125 OFF-RAMP, (LEFT INTO M21 (INAI	WLANDS EXPRESS WAY, PROCEED ALONG NEWI WR93, ALONG MR93, INTO KWAMASHU HIGHWAY NDA ROAD), ALONG M21, INTO SEA COW LAKE R HE OFF-RAMP, TURN LEFT INTO M19 (UMGENI RC	(M25), ALONG M25, RIGHT INTO N2, ALONG
12.12	2206OA21004R0	0049214 - NGONGWENI TO DURBAN	I	
	P138, TURING R CONTINUE ALO OFFICE BUILDIN	LIGHT AFTER PASSING EMASTEBHEI NG THE ROAD TURNING RIGHT INTO NG AND CONTINUE PASSING ZIMELE	NI, CONTINUE ALONG THE ROADP138, TURNING O OLD MACHOBENI ROAD, ALONG OLD MACHOBE	ENI ROAD, TURN LEFT NEAR THE OLD POST A PRIMARY SCHOOL. AT THE T-JUNCTION WITH M27
12.13	2206LS2206OA0	0049231 - RETURN ROUTES: DURBA	N TO INANDA (EMTSHEBHENI TAXI RANK)	
		IU HIGHWAY (M25), INTO MR93 AND	FIELD STREET, INTO ALBERT STREET, INTO UMO PROCEED TO EMTSHEBHENI TAXI RANK AND TO	GENI ROAD (R102) INTO NORTH COAST ROAD, O ANY OF THE STARTING POINTS MENTIONED IN
	OR			
			D STREET, INTO CANNONGATE ROAD INTO THE M25), ALONG THE M25AND PROCEED AS IN (1.4.)	N3, ALONG THE N3 (WEST BOUND), INTO THE N2, ABOVE IN REVERSE TO THE STARTING POINT.
12.14	2206LS2206OA0	0049232 - FROM CENTENARY ROAD	TAXI RANK.	
				OAD, INTO NORTH COAST ROAD, INTO KWAMASHU POINTS MENTIONED ON THE FORWARD JOURNEY
	OR			
	BOUND), INTO T STARTING.	THE N2 ALONG THE N2, LEFT INTO K		ATE ROAD, INTO THE N3 ALONG THE N3 (WEST D PROCEED A IN (1.5) ABOVE IN REVERSE TO THE
12.15	FROM ANY OF 1 ALONG M25,INT	O NORTH COAST ROAD, INTO UMGE	URBAN:VIA NORTH COAST ROAD:INTO MR93,ALC ENI ROAD AND CONTINUE AS PER (1.4)OR(1.5).	DNG THE MR93, INTO KWAMASUH HIGHWAY (M25)
12.16	2206OA21004R0	0049208 - 1. MTSEBHENI TO DURBAI	N VIA EKUKHANYENI.	
	ALONG M27 ANI ALONG M25, RIC	BHENI TAXI RANK(DESPATCHING PC D PROCEED INTO EKUKHANYENI, RE GHT INTO N2, ALONG THE N2, TURNI	ETURN ALONG M27, TURNING LEFT INTO MR93, A ING LEFT AT THE OFF-RAMP TO M21(INANDA RO	
12.17	2206OA2206LS0	0049211 - 1.4 MTSHEBHENI TO DURE	BAN VIA NGOQOKAZI.	
	M27, LEFT INTO ROAD)OFF-RAM	RTING POINT AT EMTSHEBHENI TAX MR93/M25, ALONG M25, INTO KWA-I IP, LEFT INTO M21, INTO SEA COW L	AKE ROAD, RIGHT INTO NORTH COAST ROAD, IN	HE CIRCLE, TURNING RIGHT INTO M27, ALONG LONG THE N2, TURN LEFT INTO THE M21 (INANDA NTO SOLDIER'S WAY AND PROCEED TO SOLDIER'S ARY ROAD AND PROCEED TO CENTENARY ROAD

×.					
2		transport		GAZETTE	
2		Department: Transport		LGKZNG46-2023-FEB	
	STURE STURE	Province of KwaZulu-Natal		REGION: ALL	
1)	Application Nun	nber: APP0150654	2)	Gazette Number: LGKZNG46-2023-FEB	
3)	Applicant: RB S ID NO. 60032459 Association: UN		4)	Applicant Address: P O BOX 324 UMZIMKHULU	
5)	Existing Licence ID NO. NOT APP	Holder: NOT APPLICABLE LICABLE	6)	3297 Existing Licence Holder Address: NOT APPLICABLE	
7)	Type of applicat	ion: NEW OPERATING LICENCE	8)	Operating Licence Number: NOTAVAILABLE	
9)	Vehicle Type: M	INIBUS	10)	1 X 15 (SEATED) + 0 (STANDING)	
11)	Region: HARRY	GWALA			
12.1	CLYDESDALE PF RIGHT TO RIETV TURN LEFT AT M	ROCEED AND PASS IBISI TOWNSHIP PROCEED AND PASS /LEI TAXI RANK AND HOSPITAL THERE ARE DROP-OFF AND	RIETVLE PICK-UF ND TURN	IMKULU TAXI RANK TURN RIGHT JOIN R56 PROCEED AND PASS SECONDARY SENIOR SECONDARY SCHOOL PROCEED AND TURN 'S RETURN BACK AND TURN RIGHT JOIN R56 PROCEED ABND RIGHT JOIN MARCHISON STREET AND CROSS MASGRAVE ID RETURN ON THE SAME ROUTE.	
12.2	PROCEED AND I		RHENI JU	CEED PASS CLYDSDALE J.S.S. PROCEED AND PASS IBISI/ SHIP CTION PROCEED AND TURN RIGHT JOIN R56, PASS WIMPY D TAXI RANK AND RETURN ON THE SAME ROUTE.	
12.3	FROM UMZIMKU TURN RIGHT JO	3100LL2100D510047050 - UMZIMKULU TO MATATIELE FROM UMZIMKULU TAXI RANK TURN RIGHT JOIN R56 PASS CLYDESDALE PROCEED AND PASS IBISI TOWNSHIP, RIETVLEI LOCATION PROCEED AND TURN RIGHT JOIN R56 PASS WIMPY, PROCEED JOIN HOPE STREET PROCEED AND TURN LEFT JOIN R56 PASS CEDAVILLE PROCEED AND TURN RIGHT JOIN MARKET STREET TO MATATIELE TAXI RANK AND RETURN ON THE SAME ROUTE.			
12.4	3100LL22068T10	047952 - UMZIMKULU - PIETERMARITZBURG			
	FROM UMZIMKHULU TAXI RANK TURN LEFT JOIN R56 PASS IXOPO PROCEED AND PASS RICHMOND PROCEED AND PASS THORNVILLE PROCEED ANI JOIN ALEXANDER PROCEED TURN LEFT JOIN CHIEF ALBERT STREET PROCEED TURN RIGHT JOIN LANGALIBALELE STREET PROCEED TURN LEFT JOIN BOSCHOF TURN LEFT TO SHOPRITE PIETERMARITZBURG TAXI RANK AND RETURN ON THE SAME ROUTE.				
12.5	3100LL2206LS10047062 - UMZIMKHULU TO DURBAN UMZIMKHULU TAXI RANK TURN LEFT JOIN R56 PROCEED PASS IXOPO PASS RICHMOND PROCEED AND TURN RIGHT JOIN UMLAAS ROAD AND JOIN N3 PASS CAMPERDOWN PASS MARIAN HILL TOLL PLAZA PROCEED AND TURN LEFT TO M1 RICHMOND ROAD OFF RAMP TURN LEFT TO RICHMOND ROAD PROCEED JOIN M31 OLD MAIN ROAD (DROP OFF) AND PROCEED AND TURN RIGHT TO CROMPTON ROAD TURN LEFT TO M13 PROCEED AND TURN RIGHT TO BEREA ROAD JOIN WEST STREET AND TURN LEFT TO BROOK ROAD AND TURN TO DURBAN THEATRE LANE TAXI RANK.				
	PINETOWN ALTERNATIVE ROUTE:FROM UMZIMKULU TAXI RANK TURN RIGHT JOIN R56 PASS IXOPO,PASS RICHMOND TURN RIGHT TO UMLAAS ROAI JOIN N3 TAKE M13 OFF RAMP PROCEED ON M13 TURN LEFT TO M31 OLD MAIN ROAD (DROP OFF PROCEED AND TURN RIGHT TO CROMPTON TURN LEFT TO M13 JOIN N3 PROCEED TURN RIGHT TO BEREA ROAD JOIN WEST STREET AND TURN LEFT TO BROOK ROAD AND TURN RIGHT TO DURBAN THEATRE LANE TAXI RANK.				
		SS CAMPER DOWN TURN LEFT TO UMLAAS ROAD TURN LE		TO RUSSELL STREET TURN LEFT TO PINE STREET JOIN N3 PASS 56 PASS RICHMOND PASS IXOPO PROCEED TURN RIGHT TO	
12.6	3100LL3100LI100	047063 - UMZIMKULU - UMTATA			
	RIETVLEI LOCAT	TION AND HOSPITAL PROCEED AND TURN LEFT JOIN N2 PA	SS MT. A PASS NOI	I PROCEED AND PASS IBISI LOCATION PROCEED AND PASS YLIFF PASS MT. FRERE. THERE ARE DROP OFFS, PASS QUMBU. RTH CREST CROSS UMTATA BRIDGE PROCEED AND TURN RIGHT. ITE.	
12.7	3100LL3100LL00	047956 - UMZIMKULU - RIETVLEI			
	FROM UMZIMKHULU TAXI RANK TURN RIGHT JOIN R56 PROCEED AND PASS CLYDESDALE PASS MABHOLIDI BRANCH AND THERE ARE DROP-OFFS & PICK-UPS PASS STRAL HOEK BRANCH (DROP-OFF & PICK-UPS) PROCEED TO ELUTHUMENI THERE ARE (DROP-OFFS & PICK-UPS) PROCESS TO KWAZULU AND SLOVAS (DROP-OFFS & PICK-UPS) PROCESS TO DUZE & S.DAMOYI THERE ARE (DROP-OFFS & PICK-UPS) PROCEED AND CROSS IBISI LOCATION TO ESIMPINTSHWENI & ESIHLAHLENI (DROP-OFFS & PICK-UPS) PROCEED TO KWANKOSI STOP (DROP-OFF & PICK-UPS) PROCESS & PASS GRAVE YARD TO PHOLAPAKI & MAHOBE BRANCH (DROP-OFFS & PICK-UPS) PROCEED AND CROSS GRAVE YARD TO PHOLAPAKI & MAHOBE BRANCH (DROP-OFFS & PICK-UPS) PROCEED AND CROSS DONKERHOEK BRIDGE & PASS BRIDGE PASS ERHAWUKA BRANCH TURN RIGHT TAXI RANK AND RETURN ON THE SAME ROUTE.				
12.8	3100LL31000500047954 - FROM UMZIMKHULU TAXI RANK TURN LEFT JOIN R56 PROCEED AND PASS CARISBROOK STATION PROCEED AND PASS AND HOPEWELL BRANCH AND TURN LEFT JOIN MARGARET STREET PASS IXOPO HIGH SCHOOL PROCEED AND PASS KFC AND TURN RIGHT TO IXOPO TAXI RANK AND RETURN ONTHE ROUTE. N.B:THERE ARE PICK-UPS AND DROP-OFFS ALONG THE WAY.				

×.		transport		0 A 7 F T F		
2		transport Department:		GAZETTE		
2		Transport		LGKZNG46-2023-FEB		
	Statute State	Province of KwaZulu-Natal		REGION: ALL		
1)	Application Nur	nber: APP0150655	2)	Gazette Number: LGKZNG46-2023-FEB		
3)	Applicant: BH J. ID NO. 69030260 Association: UN		4)	Applicant Address: P O BOX 539 UMZIMKHULU 3297		
5)	Existing Licenc ID NO. NOT APP	e Holder: NOT APPLICABLE PLICABLE	6)	Existing Licence Holder Address: NOT APPLICABLE		
7)	Type of applica	tion: NEW OPERATING LICENCE	8)	Operating Licence Number: NOTAVAILABLE		
9)	Vehicle Type: N	IINIBUS	10)	1 X 15 (SEATED) + 0 (STANDING)		
11)	Region: HARRY	GWALA				
12.1	CLYDESDALE P RIGHT TO RIET TURN LEFT AT I	ROCEED AND PASS IBISI TOWNSHIP PROCEED AND PASS I /LEI TAXI RANK AND HOSPITAL THERE ARE DROP-OFF AND	RIETVLE PICK-UF ID TURN	ZIMKULU TAXI RANK TURN RIGHT JOIN R56 PROCEED AND PASS EI SECONDARY SENIOR SECONDARY SCHOOL PROCEED AND TURN IPS RETURN BACK AND TURN RIGHT JOIN R56 PROCEED ABND N RIGHT JOIN MARCHISON STREET AND CROSS MASGRAVE IND RETURN ON THE SAME ROUTE.		
12.2	PROCEED AND		HENI JU	OCEED PASS CLYDSDALE J.S.S. PROCEED AND PASS IBISI/ SHIP JCTION PROCEED AND TURN RIGHT JOIN R56, PASS WIMPY AD TAXI RANK AND RETURN ON THE SAME ROUTE.		
12.3	3100LL21009Z10	0047953 - UMZIMKULU TO KOKSTAD.				
	RIETVLEI LOCA	FROM UMZIMKULU TAXI RANK TURN RIGHT JOIN R576 PROCEED AND PASS CLYDSDALE J.S.S. PROCEED AND PASS IBISI/SHIP PROCEED PASS RIETVLEI LOCATION PROCEED AND PASS, NGQUMARHENI JUNCTION PROCEED AND TURN RIGHT JOIN R56, PASS WIMPY PROCEED AND JOIN HOPE STREET PROCEED TURN RIGHT JOIN DOWER STREET TO KOKSTAD TAXI RANK AND RETURN ON THE SAME ROUTE.				
12.4	FROM UMZIMKU TURN RIGHT JO	3100LL2100D510047050 - UMZIMKULU TO MATATIELE FROM UMZIMKULU TAXI RANK TURN RIGHT JOIN R56 PASS CLYDESDALE PROCEED AND PASS IBISI TOWNSHIP, RIETVLEI LOCATION PROCEED AND TURN RIGHT JOIN R56 PASS WIMPY, PROCEED JOIN HOPE STREET PROCEED AND TURN LEFT JOIN R56 PASS CEDAVILLE PROCEED AND TURN RIGHT JOIN MARKET STREET TO MATATIELE TAXI RANK AND RETURN ON THE SAME ROUTE.				
12.5	3100LL22068T10047952 - UMZIMKULU - PIETERMARITZBURG					
	JOIN ALEXANDE		CEED TU	PASS RICHMOND PROCEED AND PASS THORNVILLE PROCEED AND URN RIGHT JOIN LANGALIBALELE STREET PROCEED TURN LEFT ETURN ON THE SAME ROUTE.		
12.6	UMZIMKHULU T N3 PASS CAMPI ROAD PROCEEI	3100LL2206LS10047062 - UMZIMKHULU TO DURBAN UMZIMKHULU TAXI RANK TURN LEFT JOIN R56 PROCEED PASS IXOPO PASS RICHMOND PROCEED AND TURN RIGHT JOIN UMLAAS ROAD AND JOIN N3 PASS CAMPERDOWN PASS MARIAN HILL TOLL PLAZA PROCEED AND TURN LEFT TO M1 RICHMOND ROAD OFF RAMP TURN LEFT TO RICHMOND ROAD PROCEED JOIN M31 OLD MAIN ROAD (DROP OFF) AND PROCEED AND TURN RIGHT TO CROMPTON ROAD TURN LEFT TO M13 PROCEED AND TURN RIGHT TO BEREA ROAD JOIN WEST STREET AND TURN LEFT TO BROOK ROAD AND TURN TO DURBAN THEATRE LANE TAXI RANK.				
	JOIN N3 TAKE N	113 OFF RAMP PROCEED ON M13 TURN LEFT TO M31 OLD M DIN N3 PROCEED TURN RIGHT TO BEREA ROAD JOIN WEST	AIN ROA	I R56 PASS IXOPO,PASS RICHMOND TURN RIGHT TO UMLAAS ROAD AD (DROP OFF PROCEED AND TURN RIGHT TO CROMPTON TURN T AND TURN LEFT TO BROOK ROAD AND TURN RIGHT TO DURBAN		
	RETURN ROUTE MARIAN HILL,PA UMZIMKHULU T	ASS CAMPER DOWN TURN LEFT TO UMLAAS ROAD TURN LE	N LEFT	TO RUSSELL STREET TURN LEFT TO PINE STREET JOIN N3 PASS R56 PASS RICHMOND PASS IXOPO PROCEED TURN RIGHT TO		
12.7	3100LL3100LI10	047063 - UMZIMKULU - UMTATA				
	RIETVLEI LOCA THERE ARE DR	TION AND HOSPITAL PROCEED AND TURN LEFT JOIN N2 PA	SS MT. A ASS NO	IN PROCEED AND PASS IBISI LOCATION PROCEED AND PASS AYLIFF PASS MT. FRERE. THERE ARE DROP OFFS, PASS QUMBU. ORTH CREST CROSS UMTATA BRIDGE PROCEED AND TURN RIGHT. DUTE.		
12.8	3100LL3100LL00	047956 - UMZIMKULU - RIETVLEI				
	FROM UMZIMKHULU TAXI RANK TURN RIGHT JOIN R56 PROCEED AND PASS CLYDESDALE PASS MABHOLIDI BRANCH AND THERE ARE DROP-OFFS & PICK-UPS) PROCESS TO ELUTHUMENI THERE ARE (DROP-OFFS & PICK-UPS) PROCESS TO KWAZULU AND SLOVAS (DROP-OFFS & PICK-UPS) PROCESS TO DUZE & S.DAMOYI THERE ARE (DROP-OFFS & PICK-UPS) PROCEED AND CROSS MATUGULU BRIDGE, TO MLOZANA (DROP-OFFS & PICK-UPS) PROCEED AND CROSS IBISI LOCATION TO ESIMPINTSHWENI & ESIHLAHLENI (DROP-OFFS & PICK-UPS) PROCESS TO DUZE & S.DAMOYI THERE ARE (DROP-OFFS & PICK-UPS) PROCEED AND CROSS BISI LOCATION TO ESIMPINTSHWENI & ESIHLAHLENI (DROP-OFFS & PICK-UPS) PROCEED TO KOKSHILL STOP (DROP-OFF & PICKUPS) PROCEED TO KWANKOSI STOP (DROP-OFFS & PICK-UPS) PROCEED TO KWANKOSI STOP (DROP-OFFS & PICK-UPS) PROCESS & PASS GRAVE YARD TO PHOLAPAKI & MAHOBE BRANCH (DROP-OFFS & PICK-UPS) PROCEED TO KWANKOSI STOP (DROP-OFFS & PICK-UPS) PROCEED AND CROSS DONKERHOEK BRIDGE & PASS BRIDGE PASS ERAWUKA BRANCH TURN RIGHT TAXI RANK AND RETURN ON THE SAME ROUTE.					
12.9	HOPEWELL BRA TAXI RANK AND			DEED AND PASS CARISBROOK STATION PROCEED AND PASS AND SCHOOL PROCEED AND PASS KFC AND TURN RIGHT TO IXOPO		

		transport		GAZETTE
2		Department:		
		Transport		REGION: ALL
	Stall Stall	Province of KwaZulu-Natal		
1)		nber: APP0150656	2)	Gazette Number: LGKZNG46-2023-FEB
3)	Applicant: DZ Z ID NO. 67081303 Association: IN/		4)	Applicant Address: 133 LITCHRICH AVENUE NEWLANDS WEST DURBAN 4037
5)	Existing Licenc ID NO. 61010353	e Holder: JR ZONDI 733088	6)	Existing Licence Holder Address: 1287 WESTRIDGE NEWLANDS WEST KWAZULU-NATAL KWA-ZULU NATAL 4037
7)	Type of applicat	tion: DECEASED TRANSFER AND NEW OPERATING	8)	Operating Licence Number: LKNKZN0151862
9)	Vehicle Type: M		10)	1 X 9-16 (SEATED) + 0 (STANDING)
11)	Region: GREAT			
12.1		10049208 - 1. MTSEBHENI TO DURBAN VIA EKUKHANYENI.		
	ALONG M27 AND ALONG M25, RIC	BHENI TAXI RANK(DESPATCHING POINT)ONM25/MR93, ALON D PROCEED INTO EKUKHANYENI, RETURN ALONG M27, TUR GHT INTO N2, ALONG THE N2, TURNING LEFT AT THE OFF-R/	NING LE AMP TO	, AROUND THA CIRCLE, PROCEED AND TURNING RIGHT INTO M27, EFT INTO MR93, ALONG MR93, INTO KWAMASHU HIGHWAY(M25), M21(INANDA ROAD), LEFT INTO INANDA ROAD, INTO SEA COW E AS PER(1.4) OR (1.5)BELOW, PICKING UP AND DROPPING OFF EN
12.2		0049211 - 1.4 MTSHEBHENI TO DURBAN VIA NGOQOKAZI.		
	NGOQOKAZI TO DURBAN. FROM THE STARTING POINT AT EMTSHEBHENI TAXI RANK ON MR25/MR93,ALONG MR93 AROUND THE CIRCLE, TURNING RIGHT INTO M27, ALONG M27, LEFT INTO MR93/M25, ALONG M25, INTO KWA-MASHU HIGHWAY(M25), TURN RIGHT INTO N2, ALONG THE N2, TURN LEFT INTO THE M21 (INANDA ROAD)OFF-RAMP, LEFT INTO M21, INTO SEA COW LAKE ROAD, RIGHT INTO NORTH COAST ROAD, INTO SOLDIER'S WAY AND PROCEED TO SOLDIER'S WAY TAXI RANK, OR RIGHT INTO LEOPOLD STREET, RIGHT INTO WARWICK AVENUE, INTO CENTENARY ROAD AND PROCEED TO CENTENARY ROAD TAXI RANK.			
12.3	3 22060A2206LS00049212 - 1.5 EMTSHEBHENI TO DURBAN VIA CONGO INANDA: CONGO TO DURBAN FROM THE STARTING POINT AT EMSTHEBHENI TAXI RANK ON M25/MR93, ALONG MR93 AROUND THE CIRCLE, TURNING RIGHT INTO M27, ALONG M2 TURNING RIGHT INTO UN-NAMED ROAD AND PROCEED TO CONGO AND RETURN ALONG THE SAME ROUTE TURNING LEFT INTO M27, ALONG M27, TURN LEFT INTO MR93, ALONG MR93, INTO KWAMASHU HIGHWAY (M25), INTO NORTH COAST ROAD (R12), INTO UMGENI ROAD, (INTO SOLDIER'S WA AND PROCEED TO SOLDIER'S WAY TAXI RANK), OR (RIGHT INTO LEOPOLD STREET, RIGHT INTO WARWICK AVENUE, INTO CENTENARY ROAD, AND PROCEED TO CENTENARY ROAD TAXI RANK). ALTERNATIVELY UMGENI ROAD, (LEFT INTO ARGYLE ROAD, RIGHT INTO BRICKHILL ROAD, INTO POINT ROAD, RIGHT INTO BAY TERRACE, RIGHT INTO STANGER STREET, LEFT INTO ORDNANCE ROAD, LEFT INTO SOLDIER'S WAY, RIGHT INTO QUEEN STREET, RIGHT INTO BAY TERRACE, RIGHT INTO STANGER STREET, LEFT INTO CONDANCE ROAD, LEFT INTO SOLDIER'S WAY, RIGHT INTO QUEEN STREET, RIGHT INTO FILD STREET AND PROCEED TO SOLDIER'S WAY TAXI RANK), SOLDIER'S WAY, RIGHT INTO OLDIER'S WAY AND PROCEED TO CONTROL ROAD, AND PROCEED TO CENTENARY ROAD AND PROCEED TO SOLDIER'S WAY RIGHT INTO OPNOLE NOT RET, RIGHT INTO QUEEN STREET, RIGHT INTO GUPOL STREET, RIGHT INTO POINT ROAD, RIGHT INTO POINT ROAD AND PROCEED TO RUBY ROAN AND PROCEED TO CENTENARY ROAD AND PROCEED TO CENTENARY ROAD AND PROCEED TO CENTENARY ROAD TAXI RANK. RIGHT INTO LEOPOLD STREET, RIGHT INTO WARWICK AVENUE, RIGHT INTO CENTENARY ROAD AND PROCEED TO CONTENARY ROAD TAXI RANK. RIGHT INTO LEOPOLD STREET, RIGHT INTO WARWICK AVENUE, RIGHT INTO CENTENARY ROAD AND PROCEED TO ROAD RO			
12.4	2206OA21004R0	0049213 - EMSTHEBHENI TO DURBAN VIA EMACHOBENI (INA	ANDA) / (GWALA'S HOUSE
	POLICE STATIO			R93,AROUND THE CIRCLE, PROCEED STRAIGHT PASSING INANDA PRESS WAY, TURNING LEFT INTO DALMENY ROAD, CONTINUE
	RETURN.			
	RETURN ALONG N2,LEFT INTO M INTO NORTH CO	G NEWLANDS EXPRESS WAY, INTO MR93, ALONG MR93, INTO 125 OFF-RAMP, (LEFT INTO M21 (INANDA ROAD), ALONG M21) KWAM , INTO S	ED ALONG NEWLANDS EXPRESS WAY TO GWALA'S HOUSE AND ASHU HIGHWAY (M25), ALONG M25, RIGHT INTO N2, ALONG EA COW LAKE ROAD, RIGHT INTO NORTH COAST ROAD, RIGHT M19 (UMGENI ROAD) INTO UMGENI ROAD (R102), ALONG UMGENI
12.5	2206OA21004R0	00049214 - NGONGWENI TO DURBAN		
	P138, TURING R CONTINUE ALO OFFICE BUILDIN	RIGHT AFTER PASSING EMASTEBHENI, CONTINUE ALONG TH NG THE ROAD TURNING RIGHT INTO OLD MACHOBENI ROAI	IE ROAE D, ALON ASSING '	G OLD MACHOBENI ROAD, TURN LEFT NEAR THE OLD POST VUSUKUKHANYA PRIMARY SCHOOL. AT THE T-JUNCTION WITH M27
12.6	NAMIBIA TO DU FROM THE STAI POLICE STATIO ROAD TO NAMIE NEWLANDS EXF M21 OFF-RAMP, ALONG UMGEN	RTING POINT AT EMTSHEBHENI TAXI RANK ON M25/MR93, A N, ALONG NEWLANDS EXPRESS WAY, TURNING INTO F16 TI BIA, CONTINUE ALONG AN UN-NAMED ROAD, TURN RIGHT IN RESS WAY, INTO MR93, ALONG MR93, INTO KWAMASHU HI , CONTINUE ALONG THE OFF-RAMP TO THE INTERSECTION I ROAD AND CONTINUE AS PER (1.4) OR (1.5) ABOVE.	LONG M REE RO/ ITO F16 GHWAY	R93 AROUND THE CIRCLE, PROCEED STRAIGHT PASSING INANDA AD, ALONG F16 TREE ROAD, TURNING LEFT INTO AN UN-NAMED TREE ROAD, RIGHT INTO NEWLANDS EXPRESS WAY, ALONG (M25), ALONG M25, TURN RIGHT INTO N2, ALONG N2, LEFT INTO 19 (UMGENI ROAD), LEFT INTO M19, INTO UMGENI ROAD (R102),
12.7	FROM EMTSHEE		41, LEF1	GHWAY (M25), ALONG THE M25, LEFT INTO THE N2, ALONG THE N2, I INTO AN OFF-RAMP TO UMHLANGA ROCKS DRIVE, LEFT INTO AN APPROVED TAXI RANK ON TANAGER WAY.

		transport Department: Transport Province of KwaZulu-Natal	GAZETTE LGKZNG46-2023-FEB REGION: ALL
12.8	2206OA21004R0	0049220 - PUTCO DEPORT TO DURBAN VIA MSHAY	AZAFE.
			I RIGHT INTO KWAMSHAYAZAFE (OLD CASSIM STORE), PROCEED ALONG THAT ARROW ROAD AND RETURN TURNING RIGHT INTO M25 AND PROCEED AS IN (1.4)
12.9	22060A21004R00049221 - PUTCO DEPOT TO DURBAN PUTCO DEPORT/SPORTS GROUND/SAWOTIFROM: EMTSHEBHENI TAXI RANK ON M25/MR93, ALONG M25, PASSING SHEMBE MEMEORIAL/KWAMAWULA, TURN LEFT INTO A ROAD OPPOSITE THE ROAD LEADING TO THE OLD PUTCO DEPORT, ALONG THIS ROAD TURNING LEFT JUST AFTER THE SPORTS GROUND, CONTINEU PASSING KWASAWOTI, AT THE T-JUNCTION TURN RIGHT PROCEEDING UNTIL THE T-JUNCTION WHICH BECOMES WESTHAM DRIVE, TURN RIGHT PASSING THE SPORTS GROUND, TURN LEFT INTO M25.		
12.10	FROM ANY OF T	1049239 - CENTENARY TO SOLDIERS WAY HE ABOVE STARTING POINTS TO DURBAN:VIA NOF D NORTH COAST ROAD, INTO UMGENI ROAD AND (RTH COAST ROAD:INTO MR93,ALONG THE MR93, INTO KWAMASUH HIGHWAY (M25) CONTINUE AS PER (1.4)OR(1.5).

		transport Department: Transport Province of KwaZulu-Natal		GAZETTE LGKZNG46-2023-FEB REGION: ALL
1)	Application Nun	nber: APP0150658	2)	Gazette Number: LGKZNG46-2023-FEB
3)	Applicant: GJ M ID NO. 51052152 Association: BE		4)	Applicant Address: P.O BOX 397 BERGVILLE 3350
5)	Existing Licence ID NO. NOT APF	• Holder: NOT APPLICABLE ·LICABLE	6)	Existing Licence Holder Address: NOT APPLICABLE
7)	Type of applicat	ion: NEW OPERATING LICENCE	8)	Operating Licence Number: NOTAVAILABLE
9)	Vehicle Type: M	INIBUS	10)	1 X 15 (SEATED) + 0 (STANDING)
11)	Region: UTHUK	ELA		
12.1	FROM BETHANY	EFT TO P340, RIGHT TO KINGSWAY, RIGHT TO TA		D P341, TURN TO A1335, TURN INTO D443, RETURN TO P341, TURN TO WEST STREET, LEFT TO BERGVILLE TAXI RANK AND RETURN

CONTINUES ON PAGE 258 OF BOOK 3

Printed by and obtainable from the Government Printer, Bosman Street, Private Bag X85, Pretoria, 0001. Contact Centre Tel: 012-748 6200. eMail: info.egazette@gpw.gov.za Publications: Tel: (012) 748 6053, 748 6061, 748 6065

This gazette is also available free online at www.gpwonline.co.za



KwaZulu-Natal Province KwaZulu-Natal Provinsie

ISIFUNDAZWE SAKWAZULU-NATALI

Provincial Gazette • Provinsiale Koerant • Igazethi Yesifundazwe

(Registered at the post office as a newspaper) • (As 'n nuusblad by die poskantoor geregistreer) (Irejistiwee njengephephandaba eposihhovisi)

Vol: 17

PIETERMARITZBURG 16 MARCH 2023 16 MAART 2023

No: 2520

PART 3 OF 3 We all have the power to prevent AIDS AIDS officets us all us all Prevention is the cure PART 3 OF 3 AIDS AIDS HELPUNE 0800 012 322 DEPARTMENT OF HEALTH

N.B. The Government Printing Works will not be held responsible for the quality of "Hard Copies" or "Electronic Files" submitted for publication purposes



		transport Department: Transport Province of KwaZulu-Natal		GAZETTE LGKZNG46-2023-FEB REGION: ALL
1)	Application Nur	nber: APP0150663	2)	Gazette Number: LGKZNG46-2023-FEB
3)	Applicant: BC N ID NO. 68020259 Association: M		4)	Applicant Address: P O BOX 370 HIBERDENE
5)	Existing Licenc ID NO. NOT APF	e Holder: NOT APPLICABLE PLICABLE	6)	4240 Existing Licence Holder Address: NOT APPLICABLE
7)	Type of applica	tion: NEW OPERATING LICENCE	8)	Operating Licence Number: NOTAVAILABLE
9)	Vehicle Type: N		10)	1 X 15 (SEATED) + 0 (STANDING)
11)	Region: UGU-O		10)	
, 12.1	22064C21004R1	0049099 - MTWALUME TO DURBAN METRO		
	MOORE ROAD C CANONGATE RO FROM AN APPR	DFF-RAMP, RIGHT INTO WARWICK AVENUE, LEF DAD AND WARWICK AVENUE AND RETURN AS F OVED TAXI RANK AT THE CORNER OF WARWIC	ET INTO ETNA LANE A PER 1.1. 2K AVENUE AND CAO	NG THE N2, INTO M4 (ALBERT LUTHULI FREEWAY), LEFT INTO AND PROCEED TO AN APPROVED TAXI RANK AT THE CORNER OF INGATE ROAD, LEFT INTO WARWICK AVENUE, RIGHT INTO ALICE
		INTO MARKET ROAD, LEFT INTO MOORE ROAL IN 1, TO THE MTWALUME TAXI RANK.), INTO M4 (ALBERT L	LUTHULI FREEWAY) ALONG THE M4, INTO THE M2 AND PROCEED
12.2	22064C2100HE0	0049100 - MTWALUME TO PORT SHEPSTONE		
	RANK (DROP AN INTO REYNOLD OR ALONG MAIN RO	ND PICK UP) LEFT INTO PORT SHEPSTONE OLD STREET, LEFT INTO NELSON MANDELA AVENU	MAIN ROAD, TURN F IE, RIGHT INTO PORT	HEPSTONE AND HIBBERDENE) LEFT INTO HIBBERDENE SPAR TAXI RIGHT INTO BAISLY STREET, RIGHT INTO CONNOR STREET, LEFT SHEPSTONE TAXI RANK. NDELA AVENUE, RIGHT INTO PORT SHEPSTONE TAXI RANK.
	OR ALONG MARBUI	RGH ROAD INTO INDUSTRIAL AREA, DROP AND	PICK AND RETURN I	NTO PORT SHEPSTONE TAXI RANK ALONG THE SAME ROUTE.
	AND INTO ISIPC OR LEFT INTO ISIPC OR FROM MTWALU	I MANDELA AVENUE RIGHT INTO REYNOLD STF IFU OLD MAIN ROAD TO UMZUMBE MAGESTERI DFU ROAD TO MABHELENI SHAYA MOYA TAXI R ME TAXI RANK ALONG KWAHLONGWA TRIBAL #	AL DISTRICT COURT RANK, DROP AND PIC AUTHORITY ROAD, RI	K UP, AND RETURN TO MTWALUME TAXI RANK. IGHT INTO PORT SHEPSTONE OLD MAIN ROAD, RIGHT INTO
	ROUTE INTO RE		NTO REYNOLD STREE	ET INTO PORT SHEPSTONE TAXI RANK AND RETURN ALONG SAME
12.3	ALONG ISIPOFL STORE PICK AN	0047688 - 1.7 FROM MTWALUME TAXI RANK TO I ROAD P73 ALONG LEFT TURN INTO PEAKSTOI ID DROP BACK TO MORRISONS CLINIC TAXI RA RITY TO HIBBERDENE.	NE D895, ALONG LEF	T TURN MSWILILI D946, ALONG RETURN FROM KWAHLONGWA INTO ETSHENI D950 PICK AND DROP ALONG KWAHLONGWA
	LEFT TURN INT	O CONNOR STREET ALONG RIGHT TURN TO RE	I INTO PORT SHEPST YNOLD STREET ALO	'ONE OLD MAIN ROAD RIGHT TURN INTO BAISLY STREET ALONG ING LEFT TURN TO PORT SHEPSTONE TAXI RANK.
	RETURN JOURN USE THE SAME	NEY ROUTES AS ABOVE. ALL LOCAL ROUTES DROF	AND PICK UPS.	
12.4	22064C22063V0	0047687 - MTWALUME TO HIBBERDENE		
		JME TAXI RANK TO HIBBERDENE LEFT TURN IN /AY ALONG LEFT TURN INTO HIBBERDENE SPA		AIN ROAD, RIGHT TURN INTO MTWALUME STATION 79 RIGHT TURN
12.5	-	0049101 - MTWALUME TO UMZINTO		
	INTO IFAFA BEA ALONG R104 WI OR	CH, NO R84 (DROP AND PICK UP) AND RETURN EST, RIGHT INTO UMZINTO AND PROCEED TO U	I TO N2 FREEWAY, AI JMZINTO TAXI RANK.	T INTO MTWALUME STATION, NO 79, LEFT INTO N2 FREEWAY, LEFT LONG N2, LEFT INTO PARK RYNIE AND PROCEED TO UMZINTO EFT INTO ESPERANZA MAIN ROAD TO UMZINTO, RIGHT INTO
	UMZINTO MAIN OR RIGHT INTO PAI	ROAD AND PROCEED RIGHT INTO UMZINTO TA RK RYNIE OLD MAIN ROAD AND PROCEED TO S	XI RANK.	TAL, RIGHT TURN INTO SCOTTBURGH TAXI RANK, DROP OFF, AND
	PROCEED ALON	NG THE SAME ROUTE TO UMZINTO.		
	INTO N2 FREEW	DAD, R104 FROM UMZINTO, LEFT INTO PARK RY	MTWALUME WEST S	TO N2 FREEWAY, LEFT INTO IFAFA BEACH, R84 DROP AND RETURN IDE OF MTWALUME R79 LEFT INTO PORT SHESPTONE OLD MAIN
		TAXI RANK ALONG MAIN ROAD RIGHT TURN IN	NTO HIBBERDENE OL	D MAIN RIGHT INTO MTWALUME TAXI RANK.

		transport Department: Transport Province of KwaZulu-Natal	GAZETTE LGKZNG46-2023-FEB REGION: ALL
12.6	2206LS22066V10	0047685 - MTWALUME TO UMZINTO	
	IFAFA BEACH N		TURN INTO MTWALUME STATION NO.79,LEFT TURN INTO N2 FREEWAY LEFT TURN INTO YAY ALONG LEFT TURN INTO PARK RYNIE UMZINTO 104 ALONG WEST OF PARK RYNIE TO TO UMZINTO TAXI RANK.
	-OR-		
	RIGHT INTO UM SCOTTBURGH H	ZINTO MAIN ROAD ALONG RIGHT TURN INTO	D MAIN ROAD ALONG LEFT TURN INTO ESPERANZA MAIN ROAD TO UMZINTO ALONG UMZINTO TAXI RANK OR RIGHT TURN INTO PARK RYNIE OLD MAIN ROAD ALONG OSPITAL RIGHT TURN INTO SCOTTBURGH TAXI RANK DROP OFF OR ALONG INTO TAXI RANK.
	BACK INTO N2 F	DAD UMZINTO LEFT TURN INTO PARK RYNIE	ROAD RIGHT TURN INTO N2 FREEWAY ALONG LEFT TURN INTO IFAFA BEACH 84 DROP TURN ALONG MTWALUME 79 LEFT TURN INTO PORT SHEPSTONE OLD MAIN ROAD
	-OR-		
	RETURN FROM RANK.	UMZINTO TAXI RANK ALONG MAIN ROAD RIG	HT TURN INTO HIBBERDENE OLD MAIN ROAD ALONG RIGHT TURNS MTWALUME TAXI
12.7	2206LS22067A10	0047684 - MTWALUME TO PORT SHEPSTONE	
	DROP AND PICK	UP THEN TURN LEFT INTO PORT SHEPSTON LEFT TURN INTO REYNOLD STREET ALONG	ORT SHEPSTONE AND HIBBERDENE TURN LEFT INTO HIBBERDENE SPAR TAXI RANK IE OLD MAIN ROAD ALONG RIGHT TURN INTO BAISLY STREET RIGHT TURN INTO CONNOR LEFT TURN INTO NELSON MANDELA AVENUE ALONG RIGHT TURN INTO PORT
	-OR-		
			CH ROAD ALONG LEFT TURN INTO NELSON MANDELA AVENUE ALONG RIGHT TURN INTO INTO FACTORIES DROP AND PICK BACK INTO PORT SHEPSTONETAXI RANK.

	transport Department: Transport Province of KwaZulu-Natal		GAZETTE LGKZNG46-2023-FEB REGION: ALL
1)	Application Number: APP0150665	2)	Gazette Number: LGKZNG46-2023-FEB
3)	Applicant: PB NZAMA ID NO. 6904155901082 Association: VULAMEHLO TAXI OWNERS ASSOCIATION	4)	Applicant Address: WARD 19 DUDUDU SCOTTSBURGH 4180
5)	Existing Licence Holder: NOT APPLICABLE ID NO. NOT APPLICABLE	6)	Existing Licence Holder Address: NOT APPLICABLE
7)	Type of application: NEW OPERATING LICENCE	8)	Operating Licence Number: NOTAVAILABLE
9)	Vehicle Type: MINIBUS	10)	1 X 15 (SEATED) + 0 (STANDING)
11)	Region: UGU-OGWINI		
	FROM ALL PICK-UP POINTS ALONG ALL MARKED AND UNMARKED R OF P197/ 3 AND P188 THEN PROCEED ALONG P197/ 3 UNTIL ARRIVIN REVERSE ROUTE: FROM THE TAXI RANK IN UMZINTO DRIVE BACKWARDS THEN PROC	IG AT A DESTIN	ATION POINT.
12.2	2206SL2206SH00055297 - AMANDAWE TO SCOTTBURGH FROM AMANDAWE JUCTION TAXI RANK PROCEED ALONG R102/ P188 TURN RIGHT INTO R102 SCOTTBURGH DIRECTION THEN LEFT AIRTH STREET THEN PARK IN THE TAXI RANK IN SCOTTBURGH. REVERSE ROUTE: FOR PURPOSE OF SETTING DOWN PASSENGERS WHOSE DESTINATION POINTS IS PARK RYNE, PROCEED ALONG AIRTH STREET TOWARDS SCOTT STREET TRAFFIC CIRCLE THEN DRIVE BACK INTO AIRTH STREET AND DRIVE STRAIGHT THEN TURN LEFT INTO R102 AND FOLLOW THE SAME FORWARS ROUTE IN REVERSE, AS STATED ABOVE IN 12. THE DIRECTION WILL LEAD BACK TO THE STARTING POINT IN AMANDAWE JUNCTION. TO PASKENGERS USING THE ROAD R102 AND DRIVE STRAIGHT INTO PARK RYNE TAXI RANK ON THE LEFT HAND SIDE. AFTER SETTING DOWN PASSENGERS USING THE ROAD R102 THE STARIING POINT.		
12.3	2206SP2206SH10055299 - AMAHLONGWA TO SCOTTBURGH FORM PICK-UP POINTS IN AMAHLONGWA RURAL AREA ALONG ALL IL LEFT INTO ROAD NUMBER P188 BECOMING R102 SCOTTBURGH DIR DESTINATION POINTS REVERSE ROUTE: SAME AS THE REVERSE ROUTE IN 12 ABOVE, THEN ALONG ROAD N ROUTES WHICJ WERE USE IN 12 ABOVE.	ECTION THEN F	FOLLOW THR ROUTE AS STATED IN ROUTE 12 ABOVE TO BOTH

		transport			GAZETTE	
2		Department:				
2		Transport			REGION: ALL	
	Stati	Province of KwaZulu-Natal			REGION. ALL	
1)	••	nber: APP0150666	2	,	Gazette Number: LGKZNG46-2023-FEB	
- /	Applicant: TG M ID NO. 75071152	251081	4)	Applicant Address: 39 TUCKER AVENUE	
	Association: BA	MBANANI TAXI ASSOCIATION(KZN)			MARGATE 4275	
	Existing Licence ID NO. NOT APP	• Holder: NOT APPLICABLE LICABLE	6)	Existing Licence Holder Address: NOT APPLICABLE	
7)	Type of applicat	ion: NEW OPERATING LICENCE	8)	Operating Licence Number: NOTAVAILABLE	
	Vehicle Type: M		1	0)	1 X 15 (SEATED) + 0 (STANDING)	
<u> </u>	Region: UGU-O					
12.1	PORT EDWARD GCILIMA AND TO STORE D1095 GI LEFT TO D1092 I	WARDS MARGATE TAXI RANK PROCEED V RAVEL XOLO SERVICE GRAVEL ROAD PRO	L AREA, PORT EDW VITH GRAVEL ROAD CEED ALONG TOWA TUKA TAXI RANK, TI	-PEN) / IZINGOLWENI TAR ROAD, TURN RIGHT PENDUKA TOWARI ENDUKA MANZAMHLOPHE GRAVEL ROAD PROCEED PASS JA S GDILIMA, KWAMKHIZA STORE - DROP OFF AND PICK UP TU I RIGHT - OKHUSHWINI GRAVEL ROAD - THOKOTHE ROAD - S	JRN
12.2	2206EO2206EZ0	0194263 - GCILIMA TO MARGATE GCILIMA T	AXI RANK.			
	D203- BHOKODIS TURN LEFT R61	SA, STOP AT MHLABULUNGILE SCHOOL, TH	IANDOKUHLE STORI SGATE TURN OFF, T	E/SH/	OOL PICK UP DROP OFF MQADI STOPPING ZONE, TURN RIGI HAKA STORE DROP OFF AND PICK UP, PROCEED ALONG D21 N RIGHT AT ALFORD AVENUE, TURN LEFT IN MARINE DRIVE,	03,
12.3	2206EO2206EZ0	0194265 - 8.GCILIMA ROUTE TO MARGATE.				
	STOPPING ZONE PROCEED ALON	E TURN RIGHT D203 BHOKODISA, STOP AT	MHLABULUNGILE SO RGATE, TURN LEFT A	снос	IPINI MBAMBI HIGH SCHOOL PICK UP AND DROP OFF, MQAD)OL, THANDOKUHLE / SHAKA STORE DROP OFF AND PICK UI RAMSGATE TURN OFF, TURN LEFT IN MARINE DRIVE, TURN F	>,
12.4	2206EV2206EZ00	0055166 - GCILIMA TO MARGATE				
	ZONE, TURN RIC D203, TURN LEF	GHT D203 - BHODISA, STOP AT MHLABULUN	GILE SCHOOL, THA	NDO	MBAMBI HIGH SCHOOL PICK UP AND DROP OFF, MQADI STO XUHLE / SHAKA STORE DROP OFF AND PICK UP PROCEED , TURN RIGHT AT ALFORD AVENUE, TURN LEFT IN MARINE D	ALONG
12.5	2206EV2206EZ00	0194264 - MVUTSHINI TO MARGATE.				
	D1091 AT BANGI RIGHT INTO FAS	JNI STORE PICK UP BANGUNI STORE, PRO	CEED THEN TURN L D DROP OFF RAMS	EFT I GATE	IANKUNTSHANE PICK UP AT MBHELE BUS STOP, TURN RIGH I INTO GRAVEL ROAD OATLANDS TOWARDS GAMALAKHE, TI T URN LEFT WITH R620 TO MARGATE-PROCEED WITH MAR	JRN
12.6	FROM MARGATE SOUTHBROOM, AT GCILIMA PHA	TURN RIGHT INTO BUSHY VALE NO.1 PROC THWA HIGH SCHOOL, TURN ON THE R102N KE RAMSGATE TURN OFF ON TOLL ROAD, T	IVE PROCEED ON T CEED ON GRAVEL RI MARINA BEACH, PICI	OAD (K ANE	R61 TOWARDS RAMSGATE, USE OLD RAMSGATE ROAD - RO D COME OUT AT BUSHY VALE NO.3 D337 - MARINA BEACH, PI ND DROP OFF ZONE AT SOUTHBROOM, TURN LEFT ON THE D D AVENUE, TURN LEFT IN R61 MARINE DRIVE TURN RIGHT IN	CK UP R102 TO
12.7	2206EZ22067A00	0055168 - MVUSHINI TO MARGATE				
	GRAVEL ROAD - INTO GRAVEL R STOP AT MBHEL	OATSLANDS - TOWARDS GAMALAKHE, TU OAD, PICK UP AND DROP OFF AT THE STAF	RN RIGHT INTO D109 R POINTS RANK, MV	97,TU UTSH	RINE DRIVE ,TURN RIGHT INTO FASCADALE ROAD TURN RIG I'URN LEFT INTO D1091 AT BUNGANI STORE PROCEED STRA SHINI STOP - OFF AND PICK UP, WILTON ROAD - PROCEED LE SHANE ROAD GRAVEL ,TURN AROUND AT MANKUTSHANE R/	IGHT FT
12.8	2206FG21008S10	0055171 - PORT EDWARD TO PORT SHEPST	ONE			
	DRIVE - GOLDEN SEA PROCEED N WITH MARINE DI MCDONALDS FA INTERSECTION,	I MOON, DROP OFF IN MARINE DRIVE - UVC MARINE DRIVE R61 TOWARDS SHELLY BEA RIVE, STOP AND PICK UP IN MARINE DRIVE RM, STOP AND DROP OFF AT PORT SHEPS TURN LEFT IN BAZELY ROAD, TURN LEFT I	DNGO BUS STOP UV CH, STOP AT ABRIE (OLD DRIVE-IN), PR STONE TECHNIKON I N CONNER STREET	ONG SPIE OCEI PROC	RIVE TOWARDS SHELLEY BEACH, MANABA PICK UP ON MAR GO - MARINE DRIVE PICK UP AND DROP OFF AT ST. MICHAE IES MARINE DRIVE AT PICK UP AND DROP OFF ZONE PROCE EED WITH MARINE DRIVE-PICK UP AND DROP OFF AT OLD CCEED WITH THE R61 - TURN RIGHT AT QUARRY ROAD IRN RIGHT IN MCARTHUR STREET. TURN RIGHT IN DENNIS ITO PORT SHEPSTONE TAXI RANK SAME ROUTE BACK.	L-ON-
12.9		0194261 - PORT EDWARD TO PORT SHEPST				
	PICK UP AND DF DROP OFF MARI ALFORD ROAD A STOP, PROCEEL AT ST MICHAELS DONALDS FARM LEFT IN BAZLEY RYDER STREET	KOP OFF AT MUNSTER, PROCEED TO TRAF NA BEACH PROCEED TOWARDS SOUTHBR NUD TURN RIGHT WITH ALFORD TO R620, P D WITH MARINE DRIVE UVONGO PICK UP A S, PROCEED TO SHELLY BEACH STOP AT A STOP AND DROP OFF PORT SHEPSTONE ROAD TURN LEFT INTO CORNNER ROAD T	ALGAR PICK UP AND OOM BUS STOP PIC ROCEED WITH R620 ND DROP OFF UVO BRI SPIES PICK UP TECHNIKON PROCE URN RIGHT IN MC A) DR(K UP) MAF NGO AND I ED W ,RTHI	IRN LEFT TO R61 AND PROCEED WITH R61 TOWARDS MUNS ROP OFF AND PROCEED TOWARDS SAN LAMEER PICK UP AI IP AND DROP. PROCEED STRAIGHT WITH R61, TURN LEFT TI ARINE DRIVE TO MANABA PICK UP AND DROP OFF AT MANAB O BUS STOP, PROCEED TO ST MICHAELS PICK UP AND DRO D DROP OFF, PROCEED WITH MARINE DRIVE TOWARDS MC WITH R61TURN RIGHT AT QUARRY ROAD INTERSECTION TU HUR STREET TURN RIGHT IN DENNIS SHEPSTONE TURN LEF SAME ROUTE BACK TO PORT EDWARD.(CHANGE OF STARTII	ND D BA BUS P OFF RN FT IN

2		transport Department:	GAZETTE LGKZNG46-2023-FEB
2		Transport Province of KwaZulu-Natal	REGION: ALL
2.10		0055162 - MARGATE TO PORT EDWARD	LLA DEL SOL,TURN RIGHT ALFORD AVENUE 61 - TURN LEFT R61 TOLL
	ROAD, PROCEER EDWARD, PICK U THE R620 TOWA	O WITH TOLL THROUGH SOUTHBHROOM, PICK UP AND DR JP AND DROPOFF AT SAN LAMEER, PROCEED ON THE R62	OP OFF SOUTHBROOM,PROCEED ALONG R620 TOWARDS PORT 20 TOWARDS TRAFALGAR,PICK AND DROP OFF AT TRAFALGAR PROCEED ON OCEED ON THE R620 PICK UP AND DROP OFF AT IZINGOLWENI TURN
2.11	2206FG2206FK0	0055163 - 2. PORT EDWARD /IZINGOLWENI/BRAEMER/MAR	GATE ROUTE.
	IZINGOLWENI, T ROAD- ENKOME PROCEED TO B	URN RIGHT - GRAVEL ROAD BRAEMAR/ NZIMANDE ROAD, NI TOWARDS NZIMANDE, PROCEED ALONG PASS ENTABI	BRAEMAR ROAD, PROCEED ALONG BRAEMAR ROAD TOWARDS ENKONENI STORE-DROP OFF AND PICK UP, PROCEED ALONG GRAVEL ENI SCHOOL, PROCEED SOMBISI STORE, TURN LEFT D861 TO WOZA WARD PROCEED PAST TONGASI SCHOOL, TONGASI TAXI RANK,BALUNA ACK.
2.12	FROM PORT ED BEACH, TURN L TURN RIGHT IN	EFT TOWARDS IZINGOLWENI, NZIMAKWE ROAD - TAR ROA	PROCEED R61 TOLL TOWARDS MARGATE, PROCEED R61 PAST PALM AD PROCEED TO THE OLD MUNSTER ROAD – MUNSTER SHOPPING CENTRE, X UP AND DROP OFF AT GATE STORE, TONGASI ROAD D1097,TURN RIGHT FT TO PORT EDWARD TAXI RANK.
2.13		0055170 - 8. LAMONT ROUTE - MARGATE.	
	PICK AND DROP STOP - STOP OI	POFF,MTHOMBOTHI SCHOOL STOPPING ZONE PROCEED FF AND PICK UP - DIP TANK, TURN OFF TO SERVICE ROAD	ONDE HIGH SCHOOL PROCEED ALONG D1091 GRAVEL ROAD, DLAMINI STOP ALONG TO LUDIMOLA CLINIC – PICK AND DROP OFF ZONE, LAMONG BIG NQMWEMABALA, TURN RIGHT TOWARDS SUNDUZA ROAD PROCEED A TAXI RANK USE THE SAME ROUTE BACK TO MARGATE TAXI RANK AND
2.14		00194259 - PORT EDWARD TO WOZA / NZIMAKWE ROUTE.	
	TURN LEFT TOW	VARDS IZINGOLWENI. NZIMAKWE ROADTARR ROAD, PF	PROCEED R61 TOLL TOWARDS MARGATE, PROCEED R61 PALM BEACH, ROCEED TO MUNSTER ROAD 7MUNSTER SHOPPING CENTRE, TURN RIGHT ROP OFF AT GATE STORE, THONGASI ROAD D1097, TURN RIGHT D0861- PORT EDWARD TAXI RANK.
2.15	2206FG220BGG	00194260 - PORT EDWARD - XOLO/ GCILIMA ROUTE	
	ROAD, TURN RI ROAD, PROCEE DROP OFF AND	GHT PENDUKA TOWARDS GCILIMA AND MARGATE TAXI R D PASS JABULANI STORE D1095 GRAVEL XOLO SERVICE	TOWARDS XOLO ROUTE TRIBAL AREA, PORT EDWARD/ IZINGOLWENI TARR ANK, PROCEED WITH GRAVEL ROAD PENDUKA MANZAMHLOPHE GRAVEL GRAVEL ROAD, PROCEED ALONG TOWARDS GCILIMA, KWA MKHIZE STORE 1 JND AT NKOTHANENI/THUTHUKA TAXI RANK, TURN RIGHT OKHUSHWINI AROUND SAME BACK.
2.16	220BGG2206EZ	00194262 - PORT EDWARD TO MARGATE.	
	PICK UP AND DI DROP OFF MAR	ROP OFF AT MUNSTER, PROCEED TO TRAFALGAR PICK U INA BEACH PROCEED TOWARDS SOUTHBROOM BUS STO	OBOT TURN LEFT TO R61 AND PROCEED WITH R61 TOWARDS MUNSTER P AND DROP OFF AND PROCEED TOWARDS SAN LAMEER PICK UP AND DP PICK UP AND DROP OFF, PROCEED STRAIGHT WITH R61, TURN LEFT TO R620 TO EMOYENI TAXI RANK, SAME ROUTE BACK TO THE RANK.
2.17	220BGG2206FG	00194258 - PORT EDWARD / BRAEMAR/IZINGOLWENI/ MAR	GATE ROUTE
	IZINGOLWENI, T ROAD – ENKON PROCEED TO B	URN RIGHT- GRAVEL ROAD BREAMER /NZIMAKWE ROAD, ENI TOWARDS NZIMAKWE, PROCEED ALONG, PASS ENTA	N LEFT INTO BREAMER ROAD. PROCEED ALONG BREAMER ROAD TOWARDS ENKONENI STORE- DROP OFF AND PICK UP, PROCEED ALONG GRAVEL ABENI SCHOOL, PROCEED SOMPISI STORE, TURN LEFT D861 TO WOZA, EDWARD, PROCEED PASS THONGASI SCHOOL, THONGASI TAXI RANK, ROUTINE BACK.
2.18	220BGY2206EZ0	0194266LAMONT ROUTE- MARGATE .	
	STOP PICK UP A LAMONT BIG ST	AND DROP OFF, MTHOMBOTHI SCHOOL STOPPING ZONE,	MLONDE HIGH SCHOOL, PROCEED ALONG D1091 GRAVEL ROAD, DLAMINI PROCEED ALONG TO LUDIMALA CLINIC PICK UP AND DROP OFF ZONE, SERVICE ROAD NGWEMABALA, TURN TOWARDS SUNDUZA TAXI RANK. USE
12.19	FROM WOZA NH ALONG D0861 T RIGHT INTO R6	URN LEFT P69 DROP OFF KWAMHAMBULA, TURN RIGHT D	DP OFF KWANDELU, PROCEED TO MSINSINI PICK AND DROP OFF, PROCEED 10097, PROCEED ALONG PICK AND DROP AT THONGATHI BUS STOP, TURN CEED TO PORT EDWARD AT THE ROBOT TURN RIGHT TO IZINGOLWENI AND E SAME ROUTE.
2.20	FROM PHENDU DROP AT THOK PICK AND DROF	OTHE, PROCEED PASS OKHUSHWINI, PROCEED PICK AND	H P732 PICK AND DROP AT MANZAMHLOPHE MPCC, PROCEED PICK AND D DROP THOLOTHE, PROCEED PICK AND DROP OFF JABULA INN, PROCEED DROP OFF AT PISTOL SALOON, PROCEED TO RAMSGATE BUS STOP PICK BACK USING THE SAME ROUTE.
2.21	FROM BRAEMA MUNSTER ROAL BOTH JOIN R61, WITH R61 PICK	D, T JUNCTION TURN LEFT OR RIGHT TO MUNSTER PICK A PROCEED PICK AND DROP PASS TRAFALGAR, SAN-LAME	T INTO P69 PICK UP AND DROP OFF AT GATE STORE, PROCEED TO IND DROP AT MUNSTER SHOPPING CENTER, THEN TURN LEFT INTO R61 ER, PROCEED PICK AND DROP MARINA BEACH, SOUTHBROOM, PROCEED ROAD, TURN LEFT INTO R620 PICK AND DROP AT RAMSGATE NORTH BUS TURN BACK USING THE SAME ROUTE.
2.22	FROM NKONEN DROP OFF BHA PROCEED PICK DROP OFF SOU	MBULA TAXI RANK, PROCEED PICK AND DROP AT GATE S AND DROP TRAFALGAR, PROCEED PICK AND DROP SAN-	I PICK AND DROP KWANDELU, PROCEED MSINSINI TURN LEFT INTO P69 TORE, PROCEED TO MUNSTER SHOPPING CENTRE, TURN LEFT INTO R61 LAMEER, PROCEED PICK AND DROP MARINA BEACH, PROCEED PICK AND OON, THEN PROCEED PICK AND DROP AT RAMSGATE BUS STOP, THEN NK AND RETURN BACK USING THE SAME ROUTE.
2.23	FROM KWALATS	, PROCEED PASS SOUTHBROOM, TURN LEFT INTO R620 F	PICK AND DROP MUNSTER, TRAFALGAR, SAN-LAMEER, PICK AND DROP VICK AND DROP PASS PISTOL SALOON, PROCEED PICK AND DROP PASS VENTRE TAXI RANK AND RETURN BACK USING THE SAME ROUTE.





REGION: ALL

12.24 KZPRERC2807565 - KWALATSHODA TO PORT EDWARD FROM KWALATSHODA PROCEED TO KWALATSHODA PROCEED TO KWALATSHODA ROAD, TURN RIGHT R61, PROCEED PICK AND DROP PASS MATIRSON SQUARE, PICK AND DROP ESTUARY HOTEL, PROCEED AND TURN RIGHT AT THE ROBOT TO IZINGOLWENI ROAD, PROCEED AND TURN LEFT INTO PORT EDWARD TAXI RANK AND RETURN BACK USING THE SAME ROUTE.

		transport Department: Transport		GAZETTE LGKZNG46-2023-FEB
	ALAN AND SALES	Province of KwaZulu-Natal		REGION: ALL
1) 3)	Applicant: SB M		2) 4)	Gazette Number: LGKZNG46-2023-FEB Applicant Address:
	ID NO. 91030655 Association: BA	MBANANI TAXI ASSOCIATION(KZN)		P.O BOX 14005 MARGATE 4275
5)	Existing Licence ID NO. NOT APP	e Holder: NOT APPLICABLE PLICABLE	6)	Existing Licence Holder Address: NOT APPLICABLE
7)	Type of applicat	tion: NEW OPERATING LICENCE	8)	Operating Licence Number: NOTAVAILABLE
9)	Vehicle Type: M		10)	1 X 15 (SEATED) + 0 (STANDING)
11)	Region: UGU-O			
12.1	PORT EDWARD GCILIMA AND TO STORE D1095 G LEFT TO D1092	OWARDS MARGATE TAXI RANK PROCEED WITH RAVEL XOLO SERVICE GRAVEL ROAD PROCEE	REA, PORT EDWARD / I GRAVEL ROAD -PEN ED ALONG TOWARDS (A TAXI RANK, TURN F	IZINGOLWENI TAR ROAD, TURN RIGHT PENDUKA TOWARDS DUKA MANZAMHLOPHE GRAVEL ROAD PROCEED PASS JABULANI GDILIMA, KWAMKHIZA STORE - DROP OFF AND PICK UP TURN RIGHT - OKHUSHWINI GRAVEL ROAD - THOKOTHE ROAD - SERVICE
12.2	2206EO2206EZ0	0194263 - GCILIMA TO MARGATE GCILIMA TAXI	RANK.	
	D203- BHOKODI TURN LEFT R61	SA, STOP AT MHLABULUNGILE SCHOOL, THANI	DOKUHLE STORE/SHA	OL PICK UP DROP OFF MQADI STOPPING ZONE, TURN RIGHT XKA STORE DROP OFF AND PICK UP, PROCEED ALONG D203, RIGHT AT ALFORD AVENUE, TURN LEFT IN MARINE DRIVE, TURN
12.3	2206EO2206EZ0	0194265 - 8.GCILIMA ROUTE TO MARGATE.		
	FROM GCILIMA TAXI RANK, GCILIMA ROAD, MARGATE SERVICE TURN LEFT NKAMPINI MBAMBI HIGH SCHOOL PICK UP AND DROP OFF, MQADI STOPPING ZONE TURN RIGHT D203 BHOKODISA, STOP AT MHLABULUNGILE SCHOOL, THANDOKUHLE / SHAKA STORE DROP OFF AND PICK UP, PROCEED ALONG D203, TURN LEFT AT R61 TOWARDS MARGATE, TURN LEFT AT RAMSGATE TURN OFF, TURN LEFT IN MARINE DRIVE, TURN RIGHT INTO EMOYENI TAXI RANK, AND RETURN OPPOSITE ROUTE BACK.			
12.4	2206EV2206EZ0	0055166 - GCILIMA TO MARGATE		
	ZONE, TURN RIC D203, TURN LEF	GHT D203 - BHODISA, STOP AT MHLABULUNGIL	E SCHOOL, THANDOK MSGATE TURN OFF, 1	IBAMBI HIGH SCHOOL PICK UP AND DROP OFF, MOADI STOPPING IUHLE / SHAKA STORE DROP OFF AND PICK UP PROCEED ALONG IURN RIGHT AT ALFORD AVENUE, TURN LEFT IN MARINE DRIVE,
12.5	2206EV2206EZ0	0194264 - MVUTSHINI TO MARGATE.		
	D1091 AT BANG RIGHT INTO FAS	UNI STORE PICK UP BANGUNI STORE, PROCEE	D THEN TURN LEFT I ROP OFF RAMSGATE	NKUNTSHANE PICK UP AT MBHELE BUS STOP, TURN RIGHT TO NTO GRAVEL ROAD OATLANDS TOWARDS GAMALAKHE, TURN TURN LEFT WITH R620 TO MARGATE-PROCEED WITH MARINE
12.6	FROM MARGATE SOUTHBROOM, AT GCILIMA PHA	TURN RIGHT INTO BUSHY VALE NO.1 PROCEEI ATHWA HIGH SCHOOL, TURN ON THE R102MAR KE RAMSGATE TURN OFF ON TOLL ROAD, TURI	D ON GRAVEL ROAD (INA BEACH, PICK AND	61 TOWARDS RAMSGATE, USE OLD RAMSGATE ROAD - ROAD AT COME OUT AT BUSHY VALE NO.3 D337 - MARINA BEACH, PICK UP) DROP OFF ZONE AT SOUTHBROOM, TURN LEFT ON THE R102 TO AVENUE, TURN LEFT IN R61 MARINE DRIVE TURN RIGHT INTO
12.7	2206EZ22067A00	0055168 - MVUSHINI TO MARGATE		
	GRAVEL ROAD - INTO GRAVEL R STOP AT MBHEL	- OATSLANDS - TOWARDS GAMALAKHE, TURN F OAD, PICK UP AND DROP OFF AT THE STAR PC	RIGHT INTO D1097,TU DINTS RANK, MVUTSH	NE DRIVE ,TURN RIGHT INTO FASCADALE ROAD TURN RIGHT INTO RN LEFT INTO D1091 AT BUNGANI STORE PROCEED STRAIGHT INI STOP - OFF AND PICK UP, WILTON ROAD - PROCEED LEFT IANE ROAD GRAVEL ,TURN AROUND AT MANKUTSHANE RANK
12.8	2206FG21008S1	0055171 - PORT EDWARD TO PORT SHEPSTON	E	
	DRIVE - GOLDEN SEA PROCEED I WITH MARINE D MCDONALDS FA INTERSECTION, SHEPSTONE, TU	N MOON, DROP OFF IN MARINE DRIVE - UVONG MARINE DRIVE R61 TOWARDS SHELLY BEACH, RIVE, STOP AND PICK UP IN MARINE DRIVE (OL RRM, STOP AND DROP OFF AT PORT SHEPSTOI TURN LEFT IN BAZELY ROAD, TURN LEFT IN C JRN LEFT IN RYDER STREET ACROSS NELSON	O BUS STOP UVONG STOP AT ABRIE SPIE D DRIVE-IN), PROCE NE TECHNIKON PROC ONNER STREET, TUR MANDELA DRIVE INT	VE TOWARDS SHELLEY BEACH, MANABA PICK UP ON MARINE O - MARINE DRIVE PICK UP AND DROP OFF AT ST. MICHAEL-ON- S MARINE DRIVE AT PICK UP AND DROP OFF ZONE PROCEED ED WITH MARINE DRIVE-PICK UP AND DROP OFF AT OLD 'EED WITH THE R61 - TURN RIGHT AT QUARRY ROAD N RIGHT IN MCARTHUR STREET, TURN RIGHT IN DENNIS O PORT SHEPSTONE TAXI RANK SAME ROUTE BACK.
12.9		0194261 - PORT EDWARD TO PORT SHEPSTON		
	PICK UP AND DF DROP OFF MAR ALFORD ROAD / STOP, PROCEEI AT ST MICHAELS DONALDS FARM LEFT IN BAZLEY RYDER STREET	ROP OFF AT MUNSTER, PROCEED TO TRAFALG INA BEACH PROCEED TOWARDS SOUTHBROOI AND TURN RIGHT WITH ALFORD TO R620, PRO D WITH MARINE DRIVE UVONGO PICK UP AND S, PROCEED TO SHELLY BEACH STOP AT ABRI I STOP AND DROP OFF PORT SHEPSTONE TEC ROAD TURN LEFT INTO CORNNER ROAD TURN	AR PICK UP AND DRO M BUS STOP PICK UP CEED WITH R620 MAR DROP OFF UVONGO SPIES PICK UP AND I HNIKON PROCEED W N RIGHT IN MC ARTHU	N LEFT TO R61 AND PROCEED WITH R61 TOWARDS MUNSTER P OFF AND PROCEED STRAIGHT WITH R61, TURN LEFT TO NND DROP. PROCEED STRAIGHT WITH R61, TURN LEFT TO INE DRIVE TO MANABA PICK UP AND DROP OFF AT MANABA BUS BUS STOP, PROCEED TO ST MICHAELS PICK UP AND DROP OFF PROCEED WITH MARINE DRIVE TOWARDS MC ITH R61TURN RIGHT AT QUARRY ROAD INTERSECTION TURN JR STREET TURN RIGHT IN DENNIS SHEPSTONE TURN LEFT IN IME ROUTE BACK TO PORT EDWARD.(CHANGE OF STARTING

transport GAZETTE Department: LGKZNG46-2023-FEB Transport **REGION: ALL** Province of KwaZulu-Natal 2206FG2206EZ00055162 - MARGATE TO PORT EDWARD 12.10 FROM MARGATE TAXI RANK TURN LEFT TO MARINE DRIVE, PICK UP AT VILLA DEL SOL, TURN RIGHT ALFORD AVENUE 61 - TURN LEFT R61 TOLL ROAD, PROCEED WITH TOLL THROUGH SOUTHBHROOM, PICK UP AND DROP OFF SOUTHBROOM, PROCEED ALONG R620 TOWARDS PORT EDWARD, PICK UP AND DROPOFF AT SAN LAMBER, PROCEED ON THE R620 TOWARDS TRAFALGAR, PICK AND DROP OFF AT TRAFALGAR PROCEED ON THE R620 TOWARDS MUNSTER, PICK UP AND DROP OFF AT MUNSTER, PROCEED ON THE R620 PICK UP AND DROP OFF AT IZINGOLWENI TURN OFF, PROCEED R620 TOWARDS PORT EDWARDS SAME ROUTE BACK TO MARGATE 12.11 2206FG2206FK00055163 - 2. PORT EDWARD /IZINGOLWENI/BRAEMER/MARGATE ROUTE FROM BRAEMAR ROAD, IZINGOLWENI, PORT EDWARD, TURN LEFT INTO BRAEMAR ROAD, PROCEED ALONG BRAEMAR ROAD TOWARDS IZINGOLWENI, TURN RIGHT - GRAVEL ROAD BRAEMAR/ NZIMANDE ROAD, ENKONENI STORE-DROP OFF AND PICK UP, PROCEED ALONG GRAVEL ROAD- ENKOMENI TOWARDS NZIMANDE, PROCEED ALONG PASS ENTABENI SCHOOL, PROCEED SOMBISI STORE, TURN LEFT D861 TO WOZA PROCEED TO BAMBULA TAXI RANK TONGAAT ROAD TOWARDS PORT EDWARD PROCEED PAST TONGASI SCHOOL, TONGASI TAXI RANK,BALUNA ROAD TURN RIGHT TOWARDS PORT EDWARD TAXI RANK SAME ROUTE BACK 12.12 2206FG2206FQ00055164 - PORT EDWARD TO WOZA 2206F020065104 - PORT EDWARD TO WOZA FROM PORT EDWARD TAXI RANK TURN RIGHT INTO MAIN ROAD ROBOTS PROCEED R61 TOLL TOWARDS MARGATE, PROCEED R61 PAST PALM BEACH, TURN LEFT TOWARDS IZINGOLWENI, NZIMAKWE ROAD - TAR ROAD PROCEED TO THE OLD MUNSTER ROAD – MUNSTER SHOPPING CENTRE, TURN RIGHT INTO IZINGOLWENI GRAVEL ROAD PASS JERICO STORE, PICK UP AND DROP OFF AT GATE STORE, TONGASI ROAD D1097,TURN RIGHT D0861 - WOZA ROAD PROCEED STRAIGHT ALONG WOZA ROAD, TURN LEFT TO PORT EDWARD TAXI RANK. 12.13 2206FG2206LS10055170 - 8. LAMONT ROUTE - MARGATE. FROM MANKUTSHANE RANK, TURN RIGHT GRAVEL ROAD D1091, STOP MONDE HIGH SCHOOL PROCEED ALONG D1091 GRAVEL ROAD, DLAMINI STOP PICK AND DROP OFF.MTHOMBOTHI SCHOOL STOPPING ZONE PROCEED ALONG TO LUDIMOLA CLINIC – PICK AND DROP OFF ZONE, LAMONG BIG STOP - STOP OFF AND PICK UP - DIP TANK, TURN OFF TO SERVICE ROAD NOMWEMBALA, TURN RIGHT TOWARDS SUNDUZA ROAD PROCEED STRAIGHT WITH DINGSTONE GRAVEL ROAD, TURN AROUND AT SUNDUZA TAXI RANK USE THE SAME ROUTE BACK TO MARGATE TAXI RANK AND RETURN 12.14 2206FG220BGG00194259 - PORT EDWARD TO WOZA / NZIMAKWE ROUTE. FROM PORT EDWARD TAXI RANK TURN RIGHT INTO MAIN ROAD ROBOT, PROCEED R61 TOLL TOWARDS MARGATE , PROCEED R61 PALM BEACH. TURN LEFT TOWARDS IZINGOLWENI. NZIMAKWE ROAD --- TARR ROAD, PROCEED TO MUNSTER ROAD /MUNSTER SHOPPING CENTRE, TURN RIGHT INTO IZINGOLWENI GRAVEL ROAD PASS JERICHO STORE PICK UP AND DROP OFF AT GATE STORE, THONGASI ROAD D1097, TURN RIGHT D0861-WOZA ROAD, PROCEED STRAIGHT ALONG WOZA ROADD, TURN LEFT TO PORT EDWARD TAXI RANK. 12.15 2206FG220BGG00194260 - PORT EDWARD - XOLO/ GCILIMA ROUTE FROM PORT EDWARD / XOLO/ GCILIMA ROUTEPORT EDWARD TAXI RANK TOWARDS XOLO ROUTE TRIBAL AREA, PORT EDWARD/ IZINGOLWENI TARR ROAD, TURN RIGHT PENDUKA TOWARDS GCILIMA AND MARGATE TAXI RANK, PROCEED WITH GRAVEL ROAD --- PENDUKA MANZAMHLOPHE GRAVEL ROAD, PROCEED PASS JABULANI STORE DI995 GRAVEL XOLO SERVICE GRAVEL ROAD, PROCEED ALONG TOWARDS GCILIMA, KWA MKHIZE STORE ? DROP OFF AND PICK UP, TURN LEFT TO D1092 NKOTHANENI, TURN AROUND AT NKOTHANENI/THUTHUKA TAXI RANK, TURN RIGHT OKHUSHWINI GRAVEL ROAD, THOKOTHE ROAD SERVICE DELIHLAZO TAXI RANK, TURN AROUND SAME BACK. 12.16 220BGG2206EZ00194262 - PORT EDWARD TO MARGATE FROM PORT EDWARD TAXI RANK TURN RIGHT TO THE ROBOT, AT THE ROBOT TURN LEFT TO R61 AND PROCEED WITH R61 TOWARDS MUNSTER PICK UP AND DROP OFF AT MUNSTER, PROCEED TO TRAFALGAR PICK UP AND DROP OFF AND PROCEED TOWARDS SAN LAMEER PICK UP AND DROP OFF MARINA BEACH PROCEED TOWARDS. SOUTHBROOM BUS STOP PICK UP AND DROP OFF, PROCEED STRAIGHT WITH R61, TURN LEFT TO ALFORD ROAD AND TURN RIGHT WITH ALFORD TO R620, PROCEED WITH R620 TO EMOYENI TAXI RANK, SAME ROUTE BACK TO THE RANK. 12.17 220BGG2206EG00194258 - PORT EDWARD / BRAEMAR/IZINGOI WENI/ MARGATE ROUTE STARTING POINT – BREAMER ROAD, IZINGOLWENI, PORT EDWARD TURN LEFT INTO BREAMER ROAD. PROCEED ALONG BREAMER ROAD TOWARDS IZINGOLWENI, TURN RIGHT- GRAVEL ROAD BREAMER /NZIMAKWE ROAD, ENKONENI STORE- DROP OFF AND PICK UP, PROCEED ALONG GRAVEL ROAD – ENKONENI TOWARDS NZIMAKWE, PROCEED ALONG, PASS ENTABENI SCHOOL, PROCEED SOMPISI STORE, TURN LEFT D861 TO WOZA, PROCEED TO BHAMBULA TAXI RANK, THONGASI ROAD TOWARDS PORT EDWARD, PROCEED PASS THONGASI SCHOOL, THONGASI TAXI RANK, BALULA ROAD, TURN RIGHT TOWARDS PORT EDWARD TAXI RANK, SAME ROUTINE BACK. 12.18 220BGY2206E700194266 - LAMONT ROUTE- MARGATE FROM MANKUNTSHANE RANK, TURN RIGHT GRAVEL ROAD D1091, STOP MLONDE HIGH SCHOOL, PROCEED ALONG D1091 GRAVEL ROAD, DLAMINI STOP PICK UP AND DROP OFF, MTHOMBOTHI SCHOOL STOPPING ZONE, PROCEED ALONG TO LUDIMALA CLINIC --- PICK UP AND DROP OFF ZONE, LAMONT BIG STOP ? DROP OFF AND PICK UP ? DIP TANK, TURN OFF TO SERVICE ROAD NGWEMABALA, TURN TOWARDS SUNDUZA TAXI RANK. USE THE SAME ROUTE BACK TO MARGATE TAXI RANK AND RETURN. KZPRERC2807320 - PORT EDWARD TO WOZA (ALTERNATIVE ROUTE) FROM WOZA NKONENI SPORTS FIELD PROCEED TO WOZA PICK AND DROP OFF KWANDELU, PROCEED TO MSINSINI PICK AND DROP OFF, PROCEED ALONG D0861 TURN LEFT P69 DROP OFF KWAMHAMBULA, TURN RIGHT D1097, PROCEED ALONG PICK AND DROP AT THONGATHI BUS STOP, TURN RIGHT INTO R61, PROCEED TO LEISURE BAY PICK AND DROP, THEN PROCEED TO PORT EDWARD AT THE ROBOT TURN RIGHT TO IZINGOLWENI AND 12.19 TURN LEFT TO PORT EDWARD TAXI RANK AND RETURN BACK USING THE SAME ROUTE KZPRERC2807369 - PHENDUKA TO MARGATE FROM PHENDUKA PICK AND DROP ESIDODANENI, PROCEED ALONG WITH P732 PICK AND DROP AT MANZAMHLOPHE MPCC, PROCEED PICK AND DROP AT THOKOTHE, PROCEED PASS OKHUSHWINI, PROCEED PICK AND DROP THOLOTHE, PROCEED PICK AND DROP OFF JABULA INN, PROCEED PICK AND DROP TO SOUTHBROOM, TURN LEFT WITH R620 PICK UP AND DROP OFF AT PISTOL SALOON, PROCEED TO RAMSGATE BUS STOP PICK AND DROP, TURN RIGHT TO EMOYENI CENTRE TAXI RANK AND RETURN BACK USING THE SAME ROUTE. 12.20 12.21 KZPRERC2807418 - BRAEMAR TO MARGATE KZPRERC2807418 - BKAEMAAR TO MARGATE FROM BRAEMAR STORE TURN RIGHT TO IZINGOLWENI ROAD, TURN LEFT INTO P69 PICK UP AND DROP OFF AT GATE STORE, PROCEED TO MUNSTER ROAD, T JUNCTION TURN LEFT OR RIGHT TO MUNSTER PICK AND DROP AT MUNSTER SHOPPING CENTER, THEN TURN LEFT INTO R61 BOTH JOIN R61, PROCEED PICK AND DROP PASS TRAFALGAR, SAN-LAMEER, PROCEED PICK AND DROP MARINA BEACH, SOUTHBROOM, PROCEED WITH R61 PICK AND DROP, RAMSGATE NORTH OFF RAMP PASS ALFORD ROAD, TURN LEFT INTO R620 PICK AND DROP AT RAMSGATE NORTH BUS STOP, PROCEED AND TURN RIGHT EMOYENI CENTRE TAXI RANK AND RETURN BACK USING THE SAME ROUTE 12.22 KZPRERC2807467 - NKONENI TO MARGATE AZPRENZ20/7407 - INCOMENT TO MARGATE FROM INKONENT OPPOSITE INKONENI SPORT FIELD PROCEED WITH D0861 PICK AND DROP KWANDELU, PROCEED MSINSINI TURN LEFT INTO P69 DROP OFF BHAMBULA TAXI RANK, PROCEED PICK AND DROP AT GATE STORE, PROCEED TO MUNSTER SHOPPING CENTRE, TURN LEFT INTO R61 PROCEED PICK AND DROP TRAFALGAR, PROCEED PICK AND DROP SAN-LAMEER, PROCEED PICK AND DROP MARINA BEACH, PROCEED PICK AND DROP OFF SOUTH BROOM, TURN LEFT R620 PICK AND DROP PISTOL SALOON, THEN PROCEED PICK AND DROP AT RAMSGATE BUS STOP, THEN PROCEED AND TURN RIGHT INTO EMOYENI CENTRE (MARGATE) TAXI RANK AND RETURN BACK USING THE SAME ROUTE 12.23 KZPRERC2807516 - KWALATSHODA TO MARGATE NET NEUCONTRACTOR NOT A CONTRACT OF A CONTRACT ON A CONTRACT OF A CONTRACT RAMSGATE BUS STOP PROCEED AND TURN RIGHT MARGATE/EMOYENI CENTRE TAXI RANK AND RETURN BACK USING THE SAME ROUTE



M.		transport		
25		transport Department:		GAZETTE
2		Transport		LGKZNG46-2023-FEB
	ATTACANE STATE	Province of KwaZulu-Natal		REGION: ALL
1)	Application Nur	nber: APP0150668	2)	Gazette Number: LGKZNG46-2023-FEB
3)	Applicant: PB N ID NO. 69041559 Association: VU		4)	Applicant Address: WARD 19 DUDUDU SCOTTSBURGH 4180
5)	Existing Licence ID NO. NOT APP	e Holder: NOT APPLICABLE PLICABLE	6)	Existing Licence Holder Address: NOT APPLICABLE
7)	Type of applicat	tion: NEW OPERATING LICENCE	8)	Operating Licence Number: NOTAVAILABLE
9)	Vehicle Type: M	IINIBUS	10)	1 X 15 (SEATED) + 0 (STANDING)
11)	Region: UGU-O	GWINI		
12.1	22067421004R10	0055280 - MKHUNYA TO DURBAN		
				I TAXI RANK ETC., DRIVE ALONG MARKED AND UNMARKED ROADS RIVE ALONG AS STATED IN ROUTE 2 ABOVE TO THE DESTINATION
			HE REVE	RSE ROUTE2 ABOVE THEN PROCEED BACK TO THE DIFFERENT
12.2	22067422066O0	0055312 - MKHUNYA TO UMZINTO		
	FROM ALL PICK-UP POINTS ALONG ALL MARKED AND UNMARKED ROARDS PROCEED ALONG P197/ 3 TURN BACK AT AMANDAWE JUCTION CORNER OF P197/ 3 AND P188 THEN PROCEED ALONG P197/ 3 UNTIL ARRIVING AT A DESTINATION POINT.			
	REVERSE ROUT	TE: I RANK IN UMZINTO DRIVE BACKWARDS THEN PROCEED AI	LONG TO	ALL THE PICK-UP POINTS.
12.3	2206SL2206LS10	0055295 - AMANDAWE TO DURBAN		
	FROM AMANDA		N LEFT I	NTO N2 FREEWAY TOWARDS NORTH AND DRIVE ALONG AS
	FREEWAY NOR ALTERNATIVELY DROM AMANDA	WE JUNCTION TAXI RANK PROCEED ALONG ROAD NUMBE TH AND THEN PROCEED AS STATED IN ROUTE 1. Y:		TURN RIGHT INTO ROAD NUMBER P78 THEN LEFT INTO N2 DRIVE STRAIGHT AND AFTER PASSING SAPPI THEN MAGABHENI
12.4		0055308 - AMANDAWE TO DURBAN		
		WE JUCTION TAXI RANK PROCEED ALONG P188 BECOMING IG R102 PASSING IIFRACOMBE THEN DRIVE TO THE DESTI		COTTSBURGH DIRECTION TURN LEFT INTO R102 UMKOMAAS POINTS USING THE SAME FORWARD ROUTE IN 1 ABOVE.
	ALTERNATIVEL	Y.		
	FROM AMANDAWE JUCTION TAXI RANK PROCEED ALONG P197/3 TURN RIGHT INTO P78 THEN LEFT INTO N2 FREEWAY NORTH AND DRIVE ALONG AS STATED ABOVE IN ROUTE 1 CARRY ON WITH P78 BECOMING MACLEAN STREET THEN TURN RIGHT INTO PATTERSON STREET BECOMING HARVEY STREET, TURN LEFT INTO MOODIE STREET THE RIGHT INTO R102 FROM SCOTTBURGH. AFTER PASSING IIFRACOMBE THEN UMGABABA CONTINUEL ALONG AND FOLLOW THE SAME FORWARD ROUTE IN 1 ABOVE. REVERSE ROUTE FROM RANK NUMBER 68A IN DURBAN FOLLOW THE REVERSE ROUTE AS STATED IN 1 ABOVE THEN ALONG N2 FREEWAY EITHER TAKE AN OFF RAMP AT UMKOMAAS AND JOIN P78 THEN DRIVE BACKWARDS USING THE SAME FORWARD ROUTE IN REVERSE TO THE STARTING POINT OR TURN LEFT INTO R102 SCOTTBURGH THEN RIGHT INTO P188 AND DRIVE BACK TO THE STARTING POINT.			
12.5	2206SL2206SH0	0055297 - AMANDAWE TO SCOTTBURGH		
	FROM AMANDAWE JUCTION TAXI RANK PROCEED ALONG R102/ P188 TURN RIGHT INTO R102 SCOTTBURGH DIRECTION THEN LEFT AIRTH STREET THEN PARK IN THE TAXI RANK IN SCOTTBURGH. REVERSE ROUTE: FOR PURPOSE OF SETTING DOWN PASSENGERS WHOSE DESTINATION POINTS IS PARK RYNE, PROCEED ALONG AIRTH STREET TOWARDS SCOTT STREET TRAFFIC CIRCLE THEN DRIVE BACK INTO AIRTH STREET AND DRIVE STRAIGHT THEN TURN LEFT INTO R102 AND FOLLOW THE SAME FOR WARS ROUTE IN REVERSE, AS STATED ABOVE IN 12. THE DIRECTION WILL LEAD BACK TO THE STARTING POINT IN AMANDAWE JUNCTION. TO PARK RYNE, PROCEED LEFT ALONG R102 AND DRIVE STRAIGHT INTO PARK RYNE TAXI RANK ON THE LEFT HAND SIDE. AFTER SETTING DOWN PASSENGERS USING THE ROAD R102 TO THE STRATING POINT.			
12.6	2206SP2206SH1	0055299 - AMAHLONGWA TO SCOTTBURGH		
	LEFT INTO ROA DESTINATION P REVERSE ROUT SAME AS THE R	D NUMBER P188 BECOMING R102 SCOTTBURGH DIRECTIO OINTS I'E:	N THEN F	ADS WHICH LEAD TO THE MAIN ROAD NUMBER P197/ 3, TURN COLLOW THR ROUTE AS STATED IN ROUTE 12 ABOVE TO BOTH DRIVE BACK TO ALL PICK-UP POINTS USING THE SAME FORWARD



transport

Department: Transport

Province of KwaZulu-Natal



REGION: ALL

2206SW2206LS00055277 - DUDUDU TO DURBAN 12.7

FROM DUDUDU TAXI RANK PICK-UP PASSENGERS FROM ALL MAIN SUCH AS D1112 AND OTHER UNMARKED ROADS, THEN DRIVE ALONG ROAD NUMBER P77 BECOMING P77/ 0 WHICH BECOMES P197/3 TURN RIGHT INTO ROAD NUMBER P78 THEN LEFT INTO N2 FREEWAY TOWARDS NORTH AND DRIVE ALONG AS STATED IN ROUTE1 ABOVE.

ALTERNATIVELY: ALONG P197/3 TURN RIGHT INTO P188 THEN LEFT INTO N2 FREEWAY NORTH AND PROCEED AS STATED IN ROUTE 1 ABOUVE.

REVERSE ROUTE

REVERSE ROUTE. FROM NUMBER 68A IN DURBAN DRIVE BACKWARDS AS STATED ABOVE ROUTE 1 THEN ALONG N2 FREEWAY EITHER TURN RIGHT INTO ROAD NUMBER P188 OR TAKE AN OFF RAMP AT UMKOMAAS AND JOIN ROAD NUMBER P78 TOWARDS THE LEFT THEN DRIVE BACK TO THE STARTING POINT USING THE SAME FORWARD ROUTE.

		transport		0 A 7FTTF
1		transport		GAZETTE
1		Department: Transport		LGKZNG46-2023-FEB
~	Statute State	Province of KwaZulu-Natal		REGION: ALL
1)	Application Nun	nber: APP0150669	2)	Gazette Number: LGKZNG46-2023-FEB
	Applicant: MW 2 ID NO. 66101058		4)	Applicant Address: P.O BOX 2011
		DMEROY TAXI ASSOCIATION		PMEROY 3020
	Existing Licence ID NO. NOT APF	e Holder: NOT APPLICABLE PLICABLE	6)	Existing Licence Holder Address: NOT APPLICABLE
7)	Type of applicat	tion: NEW OPERATING LICENCE	8)	Operating Licence Number: NOTAVAILABLE
9)	Vehicle Type: M	INIBUS	10)	1 X 15 (SEATED) + 0 (STANDING)
11)	Region: UMZIN	/ATHI		
12.1	1 2001BC11008210053076 - APPROVED ROUTES POMEROY TAXI ASSOCIATION POMEROY TO JOHANNESBURG: ALTERNATIVE 1 FROM: POMEROY TAXI RANK (5HEPSTONE STREET) TURN RIGHT INTO R33 POMEROY FOLLOW R33 TO HELPMEKAAR, FOLLOW R33 TO WILSON STREET, DUNDEE, FROM WILSON ST TURN LEFT INTO VICTORIA STREET (R68), FROM VICTORIA STREET TURN RIGHT INTO KARL LANDMAN STREET (R68), FROM KARL LANDMAN STREET FOLLOW R68 FROM R68 TURN RIGHT INTO R621, FOLLOW R621 TO HANTINGSPRUIT, FROM HATTINGSPRUIT FOLLOW R621 TO DANNHAUSER, FROM DANNHAUSER FOLLOW R62 TO 11 TURN RIGHT ON TO N11 FOLLOW N11 TO N TO N11 FOLLOW N11 TO N EVCASTLE, FROM NEWCASTLE TURN LEFT ONTO R34 (MEMEL), FOLLOW R34 TO WREEL, FOLLOW R34 TO VREDE, FOLLOW R34 TO COMELIA (R103), FOLLOW R103 TO VILLERS, FROM VILLERS TURN RIGHT ONTO N3, FOLLOW N34 TO HEIDELBURG, FOLLOW N3 TO JOHANNESBURG, FROM N3 TURN LEFT ONTO M2, FROM M2 OFF- RAMP ONTO SIEMERT ROAD (M31), FROM SIMERT ROAD (M31) FOLLOW INTO END STREET, FROM END STREET OF FRAMP ONTO ANDERSON STREET, FROM ANDERSON STREET TO NUGGET STREET, FROM NUGGET STREET, FROM END STREET (R24), FROM COMMISSIONER STREET TURN RIGHT INTO RISSIK STREET (M9), FROM RISS STREET TURN LEFT INTO COMMISSIONER STREET (R24), FROM COMMISSIONER STREET INTO RISK STREET (M9), FROM RISSIS STREET JOHANNESBURG RAILWAY STATION TAXI RANK.			
	ALTERNATIVE 2 TO WILSON STR LANDMAN STRE HATTINGSPRUIT BYPASS, FROM STREET, FROM TO STANDERTO STREET, FROM HEILDELBURG, J	RET, DUNDEE, FROM WILSON STREET TURN LEFT IN EET (R68), FROM KARL LANDMAN STREET FOLLOW R68 I FOLLOW R621 TO DANNHAUSER, FROM DANNHAUSE NEWCASTLE BYPASS FOLLOW N11 TO VOLKSRUS (LA JOUBERT STREET TURN RIGHT INTO DAN PIENAAR S DN (BOTHA STREET), FROM BOTHA STREET TURN LEF KROG STREET EXIT STANDERTON ON R23 FOLLOW R	TO VICTORIA S 8, FROM R68 TI ER FOLLOW R6 AINGSNEK STR TREET (R543), FT INTO LOMBA 223 PAS GREYL URG, FOLLOW	NTO R33 POMEROY, FOLLOW R33 TO HELPMEKAAR, FOLLOW R33 ITREET (R68), FROM VICTORIA STREET TURN RIGHT INTO KARL URN RIGHT INTO R621 FOLLOW R621 TO HATTINGSPRUIT, FROM 21 TO N11, TURN RIGHT N11, FOLLOW N11TO NEWCASTLE EET), FROM LAINGSNEK STREET TURN LEFT INTO JOUBERT FROM DAN PIENAAR STREET TURN LEFT INTO JOUBERT ARD STREET, FROM LOMBAARD STREET TURN LEFT INTO KROG INGSTAD, FOLLOW R23 PASS BALFOUR, FOLLOW R23 TO N3 TO JOHANNESBURG, FROM N3 TURN LEFT ONTO M2, FROM M2 END STREET
12.2		10053078 - POMEROY TO TUGELA FERRY.		O TUGELA FERRY TAXI RANK OFF- LOAD & LOAD AND RETURN
12.3		0053084 - POMEROY TO DUNDEE	OLLOW ROS R	
	DUNDEE, FROM			R33 TO HELPMEKAAR, FOLLOW R33 TO WILSON STREET, FOM VICTORIA STREET (R68) TURN LEFT INTO TAXI RANK OFF
12.4	LOAD AND LOAD	IS115122 - FROM POMEROY TAXI RANK (SHEPSTONE : D, ENTANYEZULU OFF LOAD AND LOAD, STRAIGHT TO .IDIMBI OFF LOAD AND LOAD AND RETURN USING THE	MACHIJANE R	N LEFT INTO R33, TURN RIGHT P363(EMZWENI) PASS EMSITHA OFF COAD OFF LOAD AND LOAD, MKHAMU OFF LOAD AND LOAD, TURN
12.5	PASS MOZANE (AND LOAD, FO	OW R33 PASS BHOVINI TURN LEFT TO P32 OFF LOAD AND LOAD, DLLOW HELPMEKAAR ROAD (P32) AND TURN LEFT P361 PASS RETURN BACK USING THE SAME ROUTE.
12.6	FROM POMERO	IS115184 - POMEROY TO EMTHALENI Y TAXI RANK TURN LEFT INTO R33, FOLLOW R33 AND S OFF LOAD AND LOAD, PASS EMTHALENI OFF LOAD /		2287, PASS GORDIN OFF LOAD AND LOAD, GO STRAIGHT WITH) RETURN USING THE SAME ROUTE.
12.7	PICK AND DROP KWAMNYOVU PI	P, FOLLOW P281 PASS KWASHANGASE PICK AND DRO	P, FOLLOW P2	W R33, TURN RIGHT INTO P281, FOLLOW P281 PASS ESTHUBINI 81 PASS GUNJANE OFF LOAD AND LOAD, FOLLOW P281 PASS A OFF LOAD AND LOAD UP TO EMANGWENI, ESDIBE PICK AND
12.8	FROM POMERO			R33 THEN TURN RIGHT INTO P281 PASS ESTHUBINI OFFLOAD AND MNYOVU OFFLOAD AND LOAD, PASS EMZWENI PICK AND DROP
12.9	PASS GWAMANI D1273 FOLLOW	DA PICK AND DROP, PASS MAKHANKANE PICK AND DF D1273 PASS EMBONGOLWENI PICK AND DROP, PASS	ROP, PASS MQ ESKHALENI PI	I LEFT INTO R33 FOLLOW R33 TO ROAD FOUR PICK AND DROP, AWENI PICK AND DROP, PASS CHWAKA THEN TURN LEFT INTO CK AND DROP PASS ESDAKENI PICK AND DROP, PASS ND DROP AND RETURN BACK USING THE SAME ROUTE.
12.10	GWAMANDA PIC	CK AND DROP, PASS MAKHANKANE PICK AND DROP, P PASS EMBONGOLWENI PICK AND DROP, PASS ESKHA	PASS MQAWEN	I LEFT INTO R33 FOLLOW R33 UP TO ROAD FOUR PICK AND DROP II PICK AND DROP, PASS CHWAKA THEN TURN LEFT INTO D1273 IRN RIGHT TO KWAGXOBANYAWO PICK AND DROP AND RETURN
12.11	FROM POMERO GWAMANDA PIC		P365 PASS NTIL	R33 TO ROUD FOUR PICK AND DROP TURN LEFT INTO P365 I PICK AND DROP PASS EHAWINI, EMNGENI, EMAZABELA,
12.12	FROM POMERO AND DROP, PAS PASS EMBONGO	S MAKHANKANE PICK AND DROP, PASS MQAWENI PIC	CK AND DROP, D1273 THEN TU	33 TO ROAD FOUR PICK AND DROP, FOLLOW GWAMANDA PICK PASS CHWAKA THEN TURN LEFT INTO D1273 FOLLOW D1273 RN RIGHT KWADUMA PICK AND DROP PASS OSIZWENI PICK AND RN BACK USING THE SAME ROUTE.





REGION: ALL

KZPRERC2802469 - POMEROY TO GREYTOWN FROM GREYTOWN TAXI RANK (SHEPSTONE STREET) TURN LEFT INTO R33 FOLLOW R33 PASS TUGELA FERRY PASS KOPI, PASS KEATES DRIFT, PASS NGOME AND DROP OFF, FOLLOW R33 THEN TURN RIGHT INTO R74, FOLLOW R74 AND TURN LEFT INTO BELL STREET AND TURN LEFT INTO SARGEANT STREET UP TO GREYTOWN TAXI RANK DROP OFF AND PICK UP AND RETURN USING THE SAME ROUTE.

		transport Department: Transport Province of KwaZulu-Natal		GAZETTE LGKZNG46-2023-FEB REGION: ALL
1)	Application Nur	nber: APP0150670	2)	Gazette Number: LGKZNG46-2023-FEB
3)	Applicant: SB M ID NO. 91030655	IZELEMU	4)	Applicant Address: P.O BOX 14005 MARGATE
5)	Existing Licence ID NO. NOT APF	e Holder: NOT APPLICABLE PLICABLE	6)	4275 Existing Licence Holder Address: NOT APPLICABLE
7)	Type of applicat	tion: NEW OPERATING LICENCE	8)	Operating Licence Number: NOTAVAILABLE
9)	Vehicle Type: M	INIBUS	10)	1 X 15 (SEATED) + 0 (STANDING)
11)	Region: UGU-O	GWINI		
12.1	PORT EDWARD GCILIMA AND TO STORE D1095 G LEFT TO D1092	OWARDS MARGATE TAXI RANK PROCEED WITH G RAVEL XOLO SERVICE GRAVEL ROAD PROCEED	EA, PORT EDWARD / GRAVEL ROAD -PENI ALONG TOWARDS (TAXI RANK, TURN R	IZINGOLWENI TAR ROAD, TURN RIGHT PENDUKA TOWARDS JUKA MANZAMHLOPHE GRAVEL ROAD PROCEED PASS JABULANI JDILIMA, KWAMKHIZA STORE - DROP OFF AND PICK UP TURN IGHT - OKHUSHWINI GRAVEL ROAD - THOKOTHE ROAD - SERVICE
12.2	2206EO2206EZ0	0194263 - GCILIMA TO MARGATE GCILIMA TAXI R	ANK.	
	D203- BHOKODI TURN LEFT R61	SA, STOP AT MHLABULUNGILE SCHOOL, THANDO	OKUHLE STORE/SHA	DL PICK UP DROP OFF MQADI STOPPING ZONE, TURN RIGHT KA STORE DROP OFF AND PICK UP, PROCEED ALONG D203, RIGHT AT ALFORD AVENUE, TURN LEFT IN MARINE DRIVE, TURN
12.3	2206EO2206EZ0	0194265 - 8.GCILIMA ROUTE TO MARGATE.		
	FROM GCILIMA TAXI RANK, GCILIMA ROAD, MARGATE SERVICE TURN LEFT NKAMPINI MBAMBI HIGH SCHOOL PICK UP AND DROP OFF, MQADI STOPPING ZONE TURN RIGHT D203 BHOKODISA, STOP AT MHLABULUNGILE SCHOOL, THANDOKUHLE / SHAKA STORE DROP OFF AND PICK UP, PROCEED ALONG D203, TURN LEFT AT R61 TOWARDS MARGATE, TURN LEFT AT RAMSGATE TURN OFF, TURN LEFT IN MARINE DRIVE, TURN RIGHT INTO EMOYENI TAXI RANK, AND RETURN OPPOSITE ROUTE BACK.			
12.4	GCILIMA TAXI R ZONE, TURN RIC D203, TURN LEF	GHT D203 - BHODISA, STOP AT MHLABULUNGILE	SCHOOL, THANDOK SGATE TURN OFF, T	BAMBI HIGH SCHOOL PICK UP AND DROP OFF, MQADI STOPPING UHLE / SHAKA STORE DROP OFF AND PICK UP PROCEED ALONG URN RIGHT AT ALFORD AVENUE, TURN LEFT IN MARINE DRIVE,
12.5	FROM MVUTSHI D1091 AT BANG RIGHT INTO FAS	UNI STORE PICK UP BANGUNI STORE, PROCEED	THEN TURN LEFT IN OP OFF RAMSGATE	IKUNTSHANE PICK UP AT MBHELE BUS STOP, TURN RIGHT TO ITO GRAVEL ROAD OATLANDS TOWARDS GAMALAKHE, TURN TURN LEFT WITH R620 TO MARGATE-PROCEED WITH MARINE
12.6	FROM MARGATE SOUTHBROOM, AT GCILIMA PHA	TURN RIGHT INTO BUSHY VALE NO.1 PROCEED (ATHWA HIGH SCHOOL, TURN ON THE R102MARIN KE RAMSGATE TURN OFF ON TOLL ROAD, TURN I	ON GRAVEL ROAD C IA BEACH, PICK AND	1 TOWARDS RAMSGATE, USE OLD RAMSGATE ROAD - ROAD AT OME OUT AT BUSHY VALE NO.3 D337 - MARINA BEACH, PICK UP DROP OFF ZONE AT SOUTHBROOM, TURN LEFT ON THE R102 TO VENUE, TURN LEFT IN R61 MARINE DRIVE TURN RIGHT INTO
12.7	2206EZ22067A00	0055168 - MVUSHINI TO MARGATE		
	GRAVEL ROAD - INTO GRAVEL R STOP AT MBHEL	- OATSLANDS - TOWARDS GAMALAKHE, TURN RIG OAD, PICK UP AND DROP OFF AT THE STAR POIN	GHT INTO D1097,TUR NTS RANK, MVUTSHI	NE DRIVE ,TURN RIGHT INTO FASCADALE ROAD TURN RIGHT INTO RN LEFT INTO D1991 AT BUNGANI STORE PROCEED STRAIGHT NI STOP - OFF AND PICK UP, WILTON ROAD - PROCEED LEFT ANE ROAD GRAVEL ,TURN AROUND AT MANKUTSHANE RANK
12.8	2206FG21008S1	0055171 - PORT EDWARD TO PORT SHEPSTONE		
	DRIVE - GOLDEN SEA PROCEED I WITH MARINE D MCDONALDS FA INTERSECTION, SHEPSTONE, TU	N MOON, DROP OFF IN MARINE DRIVE - UVONGO MARINE DRIVE R61 TOWARDS SHELLY BEACH, S' RIVE, STOP AND PICK UF IN MARINE DRIVE (OLD ARM, STOP AND DROP OFF AT PORT SHEPSTONE TURN LEFT IN BAZELY ROAD, TURN LEFT IN CON JRN LEFT IN RYDER STREET ACROSS NELSON M	BUS STOP UVONGC TOP AT ABRIE SPIES DRIVE-IN), PROCEE TECHNIKON PROCI NNER STREET, TURM	VE TOWARDS SHELLEY BEACH, MANABA PICK UP ON MARINE - MARINE DRIVE PICK UP AND DROP OFF AT ST. MICHAEL-ON- MARINE DRIVE AT PICK UP AND DROP OFF ZONE PROCEED D WITH MARINE DRIVE-PICK UP AND DROP OFF AT OLD EED WITH THE R61 - TURN RIGHT AT QUARRY ROAD N RIGHT IN MCARTHUR STREET, TURN RIGHT IN DENNIS D PORT SHEPSTONE TAXI RANK SAME ROUTE BACK.
12.9		0194261 - PORT EDWARD TO PORT SHEPSTONE		
	PICK UP AND DF DROP OFF MAR ALFORD ROAD / STOP, PROCEEI AT ST MICHAELS DONALDS FARM LEFT IN BAZLEY RYDER STREET	ROP OFF AT MUNSTER, PROCEED TO TRAFALGAI INA BEACH PROCEED TOWARDS SOUTHBROOM AND TURN RIGHT WITH ALFORD TO R620, PROCE D WITH MARINE DRIVE UVONGO PICK UP AND DF S, PROCEED TO SHELLY BEACH STOP AT ABRI SI I STOP AND DROP OFF PORT SHEPSTONE TECHI I ROAD TURN LEFT INTO CORNNER ROAD TURN I	R PICK UP AND DRO BUS STOP PICK UP EED WITH R620 MAR ROP OFF UVONGO I PIES PICK UP AND D NIKON PROCEED WI RIGHT IN MC ARTHU	I LEFT TO R61 AND PROCEED WITH R61 TOWARDS MUNSTER P OFF AND PROCEED TOWARDS AN LAMEER PICK UP AND AND DROP. PROCEED STRAIGHT WITH R61, TURN LEFT TO INE DRIVE TO MANABA PICK UP AND DROP OFF AT MANABA BUS 3US STOP, PROCEED TO ST MICHAELS PICK UP AND DROP OFF ROP OFF, PROCEED WITH MARINE DRIVE TOWARDS MC TH R61TURN RIGHT AT QUARRY ROAD INTERSECTION TURN R STREET TURN RIGHT IN DENNIS SHEPSTONE TURN LEFT IN ME ROUTE BACK TO PORT EDWARD.(CHANGE OF STARTING

2		transport Department:	GAZETTE
2		Transport	LGKZNG46-2023-FEB
	Sun Sun	Province of KwaZulu-Natal	REGION: ALL
2.10	2206FG2206EZ0	0055162 - MARGATE TO PORT EDWARD	
	ROAD, PROCEE EDWARD, PICK THE R620 TOW	D WITH TOLL THROUGH SOUTHBHROOM, PICK UP AND JP AND DROPOFF AT SAN LAMEER, PROCEED ON THE	T VILLA DEL SOL,TURN RIGHT ALFORD AVENUE 61 - TURN LEFT R61 TOLL DROP OFF SOUTHBROOM,PROCEED ALONG R620 TOWARDS PORT R620 TOWARDS TRAFALGAR,PICK AND DROP OFF AT TRAFALGAR PROCEED ON ,PROCEED ON THE R620 PICK UP AND DROP OFF AT IZINGOLWENI TURN TO MARGATE.
2.11	2206FG2206FK0	0055163 - 2. PORT EDWARD /IZINGOLWENI/BRAEMER/M	MARGATE ROUTE.
	IZINGOLWENI, 1 ROAD- ENKOME PROCEED TO B	FURN RIGHT - GRAVEL ROAD BRAEMAR/ NZIMANDE RC ENI TOWARDS NZIMANDE, PROCEED ALONG PASS ENT	TO BRAEMAR ROAD, PROCEED ALONG BRAEMAR ROAD TOWARDS JAD, ENKONENI STORE-DROP OFF AND PICK UP, PROCEED ALONG GRAVEL FABENI SCHOOL, PROCEED SOMBISI STORE, TURN LEFT D861 TO WOZA EDWARD PROCEED PAST TONGASI SCHOOL, TONGASI TAXI RANK,BALUNA FE BACK.
2.12	FROM PORT ED BEACH, TURN L TURN RIGHT IN	EFT TOWARDS IZINGOLWENI, NZIMAKWE ROAD - TAR	OTS PROCEED R61 TOLL TOWARDS MARGATE, PROCEED R61 PAST PALM ROAD PROCEED TO THE OLD MUNSTER ROAD – MUNSTER SHOPPING CENTRE, PICK UP AND DROP OFF AT GATE STORE, TONGASI ROAD D1097,TURN RIGHT LEFT TO PORT EDWARD TAXI RANK.
2.13	2206FG2206LS1	0055170 - 8. LAMONT ROUTE - MARGATE.	
	PICK AND DROP STOP - STOP O	P OFF,MTHOMBOTHI SCHOOL STOPPING ZONE PROCE FF AND PICK UP - DIP TANK, TURN OFF TO SERVICE R(P MONDE HIGH SCHOOL PROCEED ALONG D1091 GRAVEL ROAD, DLAMINI STOP ED ALONG TO LUDIMOLA CLINIC – PICK AND DROP OFF ZONE, LAMONG BIG DAD NQMWEMABALA, TURN RIGHT TOWARDS SUNDUZA ROAD PROCEED DUZA TAXI RANK USE THE SAME ROUTE BACK TO MARGATE TAXI RANK AND
2.14	2206FG220BGG	00194259 - PORT EDWARD TO WOZA / NZIMAKWE ROU	TE.
	TURN LEFT TOV	VARDS IZINGOLWENI. NZIMAKWE ROADTARR ROAD	DT, PROCEED R61 TOLL TOWARDS MARGATE, PROCEED R61 PALM BEACH, , PROCEED TO MUNSTER ROAD ?MUNSTER SHOPPING CENTRE, TURN RIGHT ID DROP OFF AT GATE STORE, THONGASI ROAD D1097, TURN RIGHT D0861- TO PORT EDWARD TAXI RANK.
2.15	2206FG220BGG	00194260 - PORT EDWARD - XOLO/ GCILIMA ROUTE	
	ROAD, TURN RI ROAD, PROCEE DROP OFF AND	GHT PENDUKA TOWARDS GCILIMA AND MARGATE TAX D PASS JABULANI STORE D1095 GRAVEL XOLO SERVI	ANK TOWARDS XOLO ROUTE TRIBAL AREA, PORT EDWARD/ IZINGOLWENI TARR KI RANK, PROCEED WITH GRAVEL ROAD PENDUKA MANZAMHLOPHE GRAVEL CE GRAVEL ROAD, PROCEED ALONG TOWARDS GCILIMA, KWA MKHIZE STORE ' ROUND AT NKOTHANENI/THUTHUKA TAXI RANK, TURN RIGHT OKHUSHWINI JAN AROUND SAME BACK.
2.16	220BGG2206EZ	00194262 - PORT EDWARD TO MARGATE.	
	PICK UP AND DI DROP OFF MAR	ROP OFF AT MUNSTER, PROCEED TO TRAFALGAR PIC NA BEACH PROCEED TOWARDS SOUTHBROOM BUS	E ROBOT TURN LEFT TO R61 AND PROCEED WITH R61 TOWARDS MUNSTER K UP AND DROP OFF AND PROCEED TOWARDS SAN LAMEER PICK UP AND STOP PICK UP AND DROP OFF, PROCEED STRAIGHT WITH R61, TURN LEFT TO VITH R620 TO EMOYENI TAXI RANK, SAME ROUTE BACK TO THE RANK.
12.17	220BGG2206FG	00194258 - PORT EDWARD / BRAEMAR/IZINGOLWENI/ N	ARGATE ROUTE
	IZINGOLWENI, 1 ROAD – ENKON PROCEED TO B	URN RIGHT- GRAVEL ROAD BREAMER /NZIMAKWE RO ENI TOWARDS NZIMAKWE, PROCEED ALONG, PASS E	URN LEFT INTO BREAMER ROAD. PROCEED ALONG BREAMER ROAD TOWARDS NAD, ENKONENI STORE- DROP OFF AND PICK UP, PROCEED ALONG GRAVEL NTABENI SCHOOL, PROCEED SOMPISI STORE, TURN LEFT D&61 TO WOZA, RT EDWARD, PROCEED PASS THONGASI SCHOOL, THONGASI TAXI RANK, AME ROUTINE BACK.
2.18	220BGY2206EZ0	00194266LAMONT ROUTE- MARGATE .	
	STOP PICK UP / LAMONT BIG ST	AND DROP OFF, MTHOMBOTHI SCHOOL STOPPING ZOI	OP MLONDE HIGH SCHOOL, PROCEED ALONG D1091 GRAVEL ROAD, DLAMINI NE, PROCEED ALONG TO LUDIMALA CLINIC PICK UP AND DROP OFF ZONE, TO SERVICE ROAD NGWEMABALA, TURN TOWARDS SUNDUZA TAXI RANK. USE
12.19	FROM WOZA NE ALONG D0861 T RIGHT INTO R6	URN LEFT P69 DROP OFF KWAMHAMBULA, TURN RIGH	DROP OFF KWANDELU, PROCEED TO MSINSINI PICK AND DROP OFF, PROCEED IT D1097, PROCEED ALONG PICK AND DROP AT THONGATHI BUS STOP, TURN PROCEED TO PORT EDWARD AT THE ROBOT TURN RIGHT TO IZINGOLWENI AND THE SAME ROUTE.
2.20	FROM PHENDU DROP AT THOK PICK AND DROF	OTHE, PROCEED PASS OKHUSHWINI, PROCEED PICK	NITH P732 PICK AND DROP AT MANZAMHLOPHE MPCC, PROCEED PICK AND AND DROP THOLOTHE, PROCEED PICK AND DROP OFF JABULA INN, PROCEED ND DROP OFF AT PISTOL SALOON, PROCEED TO RAMSGATE BUS STOP PICK RN BACK USING THE SAME ROUTE.
2.21	FROM BRAEMA MUNSTER ROA BOTH JOIN R61 WITH R61 PICK	D, T JUNCTION TURN LEFT OR RIGHT TO MUNSTER PIC , PROCEED PICK AND DROP PASS TRAFALGAR, SAN-L/	LEFT INTO P69 PICK UP AND DROP OFF AT GATE STORE, PROCEED TO CK AND DROP AT MUNSTER SHOPPING CENTER, THEN TURN LEFT INTO R61 AMEER, PROCEED PICK AND DROP MARINA BEACH, SOUTHBROOM, PROCEED IRD ROAD, TURN LEFT INTO R620 PICK AND DROP AT RAMSGATE NORTH BUS D RETURN BACK USING THE SAME ROUTE.
2.22	FROM NKONEN DROP OFF BHA PROCEED PICK DROP OFF SOU	MBULA TAXI RANK, PROCEED PICK AND DROP AT GAT AND DROP TRAFALGAR, PROCEED PICK AND DROP S	0861 PICK AND DROP KWANDELU, PROCEED MSINSINI TURN LEFT INTO P69 E STORE, PROCEED TO MUNSTER SHOPPING CENTRE, TURN LEFT INTO R61 AN-LAMEER, PROCEED PICK AND DROP MARINA BEACH, PROCEED PICK AND SALOON, THEN PROCEED PICK AND DROP AT RAMSGATE BUS STOP, THEN I RANK AND RETURN BACK USING THE SAME ROUTE.
12.23	FROM KWALATS	, PROCEED PASS SOUTHBROOM, TURN LEFT INTO R62	161 PICK AND DROP MUNSTER, TRAFALGAR, SAN-LAMEER, PICK AND DROP 20 PICK AND DROP PASS PISTOL SALOON, PROCEED PICK AND DROP PASS NI CENTRE TAXI RANK AND RETURN BACK USING THE SAME ROUTE.





REGION: ALL

12.24 KZPRERC2807565 - KWALATSHODA TO PORT EDWARD FROM KWALATSHODA PROCEED TO KWALATSHODA PROCEED TO KWALATSHODA ROAD, TURN RIGHT R61, PROCEED PICK AND DROP PASS MATIRSON SQUARE, PICK AND DROP ESTUARY HOTEL, PROCEED AND TURN RIGHT AT THE ROBOT TO IZINGOLWENI ROAD, PROCEED AND TURN LEFT INTO PORT EDWARD TAXI RANK AND RETURN BACK USING THE SAME ROUTE.

		transport Department: Transport Province of KwaZulu-Natal		GAZETTE LGKZNG46-2023-FEB REGION: ALL
1)	Application Nur	nber: APP0150672	2)	Gazette Number: LGKZNG46-2023-FEB
3)	Applicant: SB M ID NO. 91030655 Association: BA		4)	Applicant Address: P:O BOX 14005 MARGATE
5)	Existing Licenc ID NO. NOT APF	e Holder: NOT APPLICABLE PLICABLE	6)	4275 Existing Licence Holder Address: NOT APPLICABLE
7)	Type of applicat	tion: NEW OPERATING LICENCE	8)	Operating Licence Number: NOTAVAILABLE
9)	Vehicle Type: M	IINIBUS	10)	1 X 15 (SEATED) + 0 (STANDING)
11)	Region: UGU-O	GWINI		
12.1	PORT EDWARD GCILIMA AND TO STORE D1095 G LEFT TO D1092	DWARDS MARGATE TAXI RANK PROCEED WITI RAVEL XOLO SERVICE GRAVEL ROAD PROCEI	REA, PORT EDWARD A H GRAVEL ROAD -PEN ED ALONG TOWARDS KA TAXI RANK, TURN F	IZINGOLWENI TAR ROAD, TURN RIGHT PENDUKA TOWARDS DUKA MANZAMHLOPHE GRAVEL ROAD PROCEED PASS JABULANI GDILIMA, KWAMKHIZA STORE - DROP OFF AND PICK UP TURN RIGHT - OKHUSHWINI GRAVEL ROAD - THOKOTHE ROAD - SERVICE
12.2	2206EO2206EZ0	0194263 - GCILIMA TO MARGATE GCILIMA TAX	I RANK.	
	D203- BHOKODI TURN LEFT R61	SA, STOP AT MHLABULUNGILE SCHOOL, THAN	DOKUHLE STORE/SH/	OL PICK UP DROP OFF MQADI STOPPING ZONE, TURN RIGHT XKA STORE DROP OFF AND PICK UP, PROCEED ALONG D203, RIGHT AT ALFORD AVENUE, TURN LEFT IN MARINE DRIVE, TURN
12.3	2206EO2206EZ0	0194265 - 8.GCILIMA ROUTE TO MARGATE.		
	FROM GCILIMA TAXI RANK, GCILIMA ROAD, MARGATE SERVICE TURN LEFT NKAMPINI MBAMBI HIGH SCHOOL PICK UP AND DROP OFF, MQADI STOPPING ZONE TURN RIGHT D203 BHOKODISA, STOP AT MHLABULUNGILE SCHOOL, THANDOKUHLE / SHAKA STORE DROP OFF AND PICK UP, PROCEED ALONG D203, TURN LEFT AT R&I TOWARDS MARGATE, TURN LEFT AT RAMSGATE TURN OFF, TURN LEFT IN MARINE DRIVE, TURN RIGHT INTO EMOYENI TAXI RANK, AND RETURN OPPOSITE ROUTE BACK.			
12.4	2206EV2206EZ0	0055166 - GCILIMA TO MARGATE		
	ZONE, TURN RIG D203, TURN LEF	GHT D203 - BHODISA, STOP AT MHLABULUNGIL	E SCHOOL, THANDOR MSGATE TURN OFF,	IBAMBI HIGH SCHOOL PICK UP AND DROP OFF, MQADI STOPPING LUHLE / SHAKA STORE DROP OFF AND PICK UP PROCEED ALONG FURN RIGHT AT ALFORD AVENUE, TURN LEFT IN MARINE DRIVE,
12.5	FROM MVUTSHI D1091 AT BANG RIGHT INTO FAS	UNI STORE PICK UP BANGUNI STORE, PROCER	ED THEN TURN LEFT I DROP OFF RAMSGATE	NKUNTSHANE PICK UP AT MBHELE BUS STOP, TURN RIGHT TO NTO GRAVEL ROAD OATLANDS TOWARDS GAMALAKHE, TURN TURN LEFT WITH R620 TO MARGATE-PROCEED WITH MARINE
12.6	FROM MARGAT SOUTHBROOM, AT GCILIMA PHA	TURN RIGHT INTO BUSHY VALE NO.1 PROCEE ATHWA HIGH SCHOOL, TURN ON THE R102MAF KE RAMSGATE TURN OFF ON TOLL ROAD, TUR	D ON GRAVEL ROAD RINA BEACH, PICK AND	31 TOWARDS RAMSGATE, USE OLD RAMSGATE ROAD - ROAD AT 20ME OUT AT BUSHY VALE NO.3 D337 - MARINA BEACH, PICK UP 0 DROP OFF ZONE AT SOUTHBROOM, TURN LEFT ON THE R102 TO AVENUE, TURN LEFT IN R61 MARINE DRIVE TURN RIGHT INTO
12.7	2206EZ22067A0	0055168 - MVUSHINI TO MARGATE		
	GRAVEL ROAD INTO GRAVEL R STOP AT MBHEI	- OATSLANDS - TOWARDS GAMALAKHE, TURN OAD, PICK UP AND DROP OFF AT THE STAR P(RIGHT INTO D1097,TU DINTS RANK, MVUTSH	NE DRIVE ,TURN RIGHT INTO FASCADALE ROAD TURN RIGHT INTO RN LEFT INTO D1091 AT BUNGANI STORE PROCEED STRAIGHT INI STOP - OFF AND PICK UP, WILTON ROAD - PROCEED LEFT IANE ROAD GRAVEL ,TURN AROUND AT MANKUTSHANE RANK
12.8	2206FG21008S1	0055171 - PORT EDWARD TO PORT SHEPSTON	IE	
	DRIVE - GOLDEI SEA PROCEED WITH MARINE D MCDONALDS FA INTERSECTION,	N MOON, DROP OFF IN MARINE DRIVE - UVONO MARINE DRIVE R61 TOWARDS SHELLY BEACH, RIVE, STOP AND PICK UP IN MARINE DRIVE (O RRM, STOP AND DROP OFF AT PORT SHEPSTO TURN LEFT IN BAZELY ROAD, TURN LEFT IN C	GO BUS STOP UVONG , STOP AT ABRIE SPIE LD DRIVE-IN), PROCEI NE TECHNIKON PROC CONNER STREET, TUR	VE TOWARDS SHELLEY BEACH, MANABA PICK UP ON MARINE O - MARINE DRIVE PICK UP AND DROP OFF AT ST. MICHAEL-ON- S MARINE DRIVE AT PICK UP AND DROP OFF AT OLD ED WITH MARINE DRIVE-PICK UP AND DROP OFF AT OLD EED WITH THE R61 - TURN RIGHT AT QUARRY ROAD N RIGHT IN MCARTHUR STREET, TURN RIGHT IN DENNIS O PORT SHEPSTONE TAXI RANK SAME ROUTE BACK.
12.9	2206FG22067A0	0194261 - PORT EDWARD TO PORT SHEPSTON	IE	
	PICK UP AND DF DROP OFF MAR ALFORD ROAD J STOP, PROCEEI AT ST MICHAEL DONALDS FARM LEFT IN BAZLEY RYDER STREET	ROP OFF AT MUNSTER, PROCEED TO TRAFAL INA BEACH PROCEED TOWARDS SOUTHBROC AND TURN RIGHT WITH ALFORD TO R620, PRO D WITH MARINE DRIVE UVONGO PICK UP AND S, PROCEED TO SHELLY BEACH STOP AT ABR I STOP AND DROP OFF PORT SHEPSTONE TEC ROAD TURN LEFT INTO CORNNER ROAD TUR	GAR PICK UP AND DRO M BUS STOP PICK UP CEED WITH R620 MAF DROP OFF UVONGO I SPIES PICK UP AND I SHISPICK UP AND I CHNIKON PROCEED W N RIGHT IN MC ARTHU	N LEFT TO R61 AND PROCEED WITH R61 TOWARDS MUNSTER PP OFF AND PROCEED TOWARDS SAN LAMEER PICK UP AND AND DROP. PROCEED STRAIGHT WITH R61, TURN LEFT TO RINE DRIVE TO MANABA PICK UP AND DROP OFF AT MANABA BUS BUS STOP, PROCEED TO ST MICHAELS PICK UP AND DROP OFF PROCEED WITH MARINE DRIVE TOWARDS MC ITH R61TURN RIGHT AT QUARRY ROAD INTERSECTION TURN JR STREET TURN RIGHT IN DENNIS SHEPSTONE TURN LEFT IN ME ROUTE BACK TO PORT EDWARD.(CHANGE OF STARTING

transport GAZETTE Department: LGKZNG46-2023-FEB Transport **REGION: ALL** Province of KwaZulu-Natal 2206FG2206EZ00055162 - MARGATE TO PORT EDWARD 12.10 FROM MARGATE TAXI RANK TURN LEFT TO MARINE DRIVE, PICK UP AT VILLA DEL SOL, TURN RIGHT ALFORD AVENUE 61 - TURN LEFT R61 TOLL ROAD, PROCEED WITH TOLL THROUGH SOUTHBHROOM, PICK UP AND DROP OFF SOUTHBROOM, PROCEED ALONG R620 TOWARDS PORT EDWARD, PICK UP AND DROPOFF AT SAN LAMBER, PROCEED ON THE R620 TOWARDS TRAFALGAR, PICK AND DROP OFF AT TRAFALGAR PROCEED ON THE R620 TOWARDS MUNSTER, PICK UP AND DROP OFF AT MUNSTER, PROCEED ON THE R620 PICK UP AND DROP OFF AT IZINGOLWENI TURN OFF, PROCEED R620 TOWARDS PORT EDWARDS SAME ROUTE BACK TO MARGATE 12.11 2206FG2206FK00055163 - 2. PORT EDWARD /IZINGOLWENI/BRAEMER/MARGATE ROUTE FROM BRAEMAR ROAD, IZINGOLWENI, PORT EDWARD, TURN LEFT INTO BRAEMAR ROAD, PROCEED ALONG BRAEMAR ROAD TOWARDS IZINGOLWENI, TURN RIGHT - GRAVEL ROAD BRAEMAR/ NZIMANDE ROAD, ENKONENI STORE-DROP OFF AND PICK UP, PROCEED ALONG GRAVEL ROAD- ENKOMENI TOWARDS NZIMANDE, PROCEED ALONG PASS ENTABENI SCHOOL, PROCEED SOMBISI STORE, TURN LEFT D861 TO WOZA PROCEED TO BAMBULA TAXI RANK TONGAAT ROAD TOWARDS PORT EDWARD PROCEED PAST TONGASI SCHOOL, TONGASI TAXI RANK,BALUNA ROAD TURN RIGHT TOWARDS PORT EDWARD TAXI RANK SAME ROUTE BACK 12.12 2206FG2206FQ00055164 - PORT EDWARD TO WOZA 2206F020065104 - PORT EDWARD TO WOZA FROM PORT EDWARD TAXI RANK TURN RIGHT INTO MAIN ROAD ROBOTS PROCEED R61 TOLL TOWARDS MARGATE, PROCEED R61 PAST PALM BEACH, TURN LEFT TOWARDS IZINGOLWENI, NZIMAKWE ROAD - TAR ROAD PROCEED TO THE OLD MUNSTER ROAD – MUNSTER SHOPPING CENTRE, TURN RIGHT INTO IZINGOLWENI GRAVEL ROAD PASS JERICO STORE, PICK UP AND DROP OFF AT GATE STORE, TONGASI ROAD D1097,TURN RIGHT D0861 - WOZA ROAD PROCEED STRAIGHT ALONG WOZA ROAD, TURN LEFT TO PORT EDWARD TAXI RANK. 12.13 2206FG2206LS10055170 - 8. LAMONT ROUTE - MARGATE. FROM MANKUTSHANE RANK, TURN RIGHT GRAVEL ROAD D1091, STOP MONDE HIGH SCHOOL PROCEED ALONG D1091 GRAVEL ROAD, DLAMINI STOP PICK AND DROP OFF,MTHOMBOTHI SCHOOL STOPPING ZONE PROCEED ALONG TO LUDIMOLA CLINIC – PICK AND DROP OFF ZONE, LAMONG BIG STOP - STOP OFF AND PICK UP - DIP TANK, TURN OFF TO SERVICE ROAD NOMWEMBALA, TURN RIGHT TOWARDS SUNDUZA ROAD PROCEED STRAIGHT WITH DINGSTONE GRAVEL ROAD, TURN AROUND AT SUNDUZA TAXI RANK USE THE SAME ROUTE BACK TO MARGATE TAXI RANK AND RETURN 12.14 2206FG220BGG00194259 - PORT EDWARD TO WOZA / NZIMAKWE ROUTE. FROM PORT EDWARD TAXI RANK TURN RIGHT INTO MAIN ROAD ROBOT, PROCEED R61 TOLL TOWARDS MARGATE , PROCEED R61 PALM BEACH. TURN LEFT TOWARDS IZINGOLWENI. NZIMAKWE ROAD --- TARR ROAD, PROCEED TO MUNSTER ROAD /MUNSTER SHOPPING CENTRE, TURN RIGHT INTO IZINGOLWENI GRAVEL ROAD PASS JERICHO STORE PICK UP AND DROP OFF AT GATE STORE, THONGASI ROAD D1097, TURN RIGHT D0861-WOZA ROAD, PROCEED STRAIGHT ALONG WOZA ROADD, TURN LEFT TO PORT EDWARD TAXI RANK. 12.15 2206FG220BGG00194260 - PORT EDWARD - XOLO/ GCILIMA ROUTE FROM PORT EDWARD / XOLO/ GCILIMA ROUTEPORT EDWARD TAXI RANK TOWARDS XOLO ROUTE TRIBAL AREA, PORT EDWARD/ IZINGOLWENI TARR ROAD, TURN RIGHT PENDUKA TOWARDS GCILIMA AND MARGATE TAXI RANK, PROCEED WITH GRAVEL ROAD --- PENDUKA MANZAMHLOPHE GRAVEL ROAD, PROCEED PASS JABULANI STORE DI995 GRAVEL XOLO SERVICE GRAVEL ROAD, PROCEED ALONG TOWARDS GCILIMA, KWA MKHIZE STORE ? DROP OFF AND PICK UP, TURN LEFT TO D1092 NKOTHANENI, TURN AROUND AT NKOTHANENI/THUTHUKA TAXI RANK, TURN RIGHT OKHUSHWINI GRAVEL ROAD, THOKOTHE ROAD SERVICE DELIHLAZO TAXI RANK, TURN AROUND SAME BACK. 12.16 220BGG2206EZ00194262 - PORT EDWARD TO MARGATE FROM PORT EDWARD TAXI RANK TURN RIGHT TO THE ROBOT, AT THE ROBOT TURN LEFT TO R61 AND PROCEED WITH R61 TOWARDS MUNSTER PICK UP AND DROP OFF AT MUNSTER, PROCEED TO TRAFALGAR PICK UP AND DROP OFF AND PROCEED TOWARDS SAN LAMEER PICK UP AND DROP OFF MARINA BEACH PROCEED TOWARDS. SOUTHBROOM BUS STOP PICK UP AND DROP OFF, PROCEED STRAIGHT WITH R61, TURN LEFT TO ALFORD ROAD AND TURN RIGHT WITH ALFORD TO R620, PROCEED WITH R620 TO EMOYENI TAXI RANK, SAME ROUTE BACK TO THE RANK. 12.17 220BGG2206EG00194258 - PORT EDWARD / BRAEMAR/IZINGOI WENI/ MARGATE ROUTE STARTING POINT – BREAMER ROAD, IZINGOLWENI, PORT EDWARD TURN LEFT INTO BREAMER ROAD. PROCEED ALONG BREAMER ROAD TOWARDS IZINGOLWENI, TURN RIGHT- GRAVEL ROAD BREAMER /NZIMAKWE ROAD, ENKONENI STORE- DROP OFF AND PICK UP, PROCEED ALONG GRAVEL ROAD – ENKONENI TOWARDS NZIMAKWE, PROCEED ALONG, PASS ENTABENI SCHOOL, PROCEED SOMPISI STORE, TURN LEFT D861 TO WOZA, PROCEED TO BHAMBULA TAXI RANK, THONGASI ROAD TOWARDS PORT EDWARD, PROCEED PASS THONGASI SCHOOL, THONGASI TAXI RANK, BALULA ROAD, TURN RIGHT TOWARDS PORT EDWARD TAXI RANK, SAME ROUTINE BACK. 12.18 220BGY2206E700194266 - LAMONT ROUTE- MARGATE FROM MANKUNTSHANE RANK, TURN RIGHT GRAVEL ROAD D1091, STOP MLONDE HIGH SCHOOL, PROCEED ALONG D1091 GRAVEL ROAD, DLAMINI STOP PICK UP AND DROP OFF, MTHOMBOTHI SCHOOL STOPPING ZONE, PROCEED ALONG TO LUDIMALA CLINIC --- PICK UP AND DROP OFF ZONE, LAMONT BIG STOP ? DROP OFF AND PICK UP ? DIP TANK, TURN OFF TO SERVICE ROAD NGWEMABALA, TURN TOWARDS SUNDUZA TAXI RANK. USE THE SAME ROUTE BACK TO MARGATE TAXI RANK AND RETURN. KZPRERC2807320 - PORT EDWARD TO WOZA (ALTERNATIVE ROUTE) FROM WOZA NKONENI SPORTS FIELD PROCEED TO WOZA PICK AND DROP OFF KWANDELU, PROCEED TO MSINSINI PICK AND DROP OFF, PROCEED ALONG D0861 TURN LEFT P69 DROP OFF KWAMHAMBULA, TURN RIGHT D1097, PROCEED ALONG PICK AND DROP AT THONGATHI BUS STOP, TURN RIGHT INTO R61, PROCEED TO LEISURE BAY PICK AND DROP, THEN PROCEED TO PORT EDWARD AT THE ROBOT TURN RIGHT TO IZINGOLWENI AND 12.19 TURN LEFT TO PORT EDWARD TAXI RANK AND RETURN BACK USING THE SAME ROUTE KZPRERC2807369 - PHENDUKA TO MARGATE FROM PHENDUKA PICK AND DROP ESIDODANENI, PROCEED ALONG WITH P732 PICK AND DROP AT MANZAMHLOPHE MPCC, PROCEED PICK AND DROP AT THOKOTHE, PROCEED PASS OKHUSHWINI, PROCEED PICK AND DROP THOLOTHE, PROCEED PICK AND DROP OFF JABULA INN, PROCEED PICK AND DROP TO SOUTHBROOM, TURN LEFT WITH R620 PICK UP AND DROP OFF AT PISTOL SALOON, PROCEED TO RAMSGATE BUS STOP PICK AND DROP, TURN RIGHT TO EMOYENI CENTRE TAXI RANK AND RETURN BACK USING THE SAME ROUTE. 12.20 12.21 KZPRERC2807418 - BRAEMAR TO MARGATE KZPRERC2807418 - BKAEMAAR TO MARGATE FROM BRAEMAR STORE TURN RIGHT TO IZINGOLWENI ROAD, TURN LEFT INTO P69 PICK UP AND DROP OFF AT GATE STORE, PROCEED TO MUNSTER ROAD, T JUNCTION TURN LEFT OR RIGHT TO MUNSTER PICK AND DROP AT MUNSTER SHOPPING CENTER, THEN TURN LEFT INTO R61 BOTH JOIN R61, PROCEED PICK AND DROP PASS TRAFALGAR, SAN-LAMEER, PROCEED PICK AND DROP MARINA BEACH, SOUTHBROOM, PROCEED WITH R61 PICK AND DROP, RAMSGATE NORTH OFF RAMP PASS ALFORD ROAD, TURN LEFT INTO R620 PICK AND DROP AT RAMSGATE NORTH BUS STOP, PROCEED AND TURN RIGHT EMOYENI CENTRE TAXI RANK AND RETURN BACK USING THE SAME ROUTE 12.22 KZPRERC2807467 - NKONENI TO MARGATE AZPRENZ20/7407 - INCOMENT TO MARGATE FROM INKONENT OPPOSITE INKONENI SPORT FIELD PROCEED WITH D0861 PICK AND DROP KWANDELU, PROCEED MSINSINI TURN LEFT INTO P69 DROP OFF BHAMBULA TAXI RANK, PROCEED PICK AND DROP AT GATE STORE, PROCEED TO MUNSTER SHOPPING CENTRE, TURN LEFT INTO R61 PROCEED PICK AND DROP TRAFALGAR, PROCEED PICK AND DROP SAN-LAMEER, PROCEED PICK AND DROP MARINA BEACH, PROCEED PICK AND DROP OFF SOUTH BROOM, TURN LEFT R620 PICK AND DROP PISTOL SALOON, THEN PROCEED PICK AND DROP AT RAMSGATE BUS STOP, THEN PROCEED AND TURN RIGHT INTO EMOYENI CENTRE (MARGATE) TAXI RANK AND RETURN BACK USING THE SAME ROUTE 12.23 KZPRERC2807516 - KWALATSHODA TO MARGATE NET NEUCONTRACTOR NOT A CONTRACT OF A CONTRACT ON A CONTRACT OF A CONTRACT RAMSGATE BUS STOP PROCEED AND TURN RIGHT MARGATE/EMOYENI CENTRE TAXI RANK AND RETURN BACK USING THE SAME ROUTE



	transport Department: Transport Province of KwaZulu-Natal		GAZETTE LGKZNG46-2023-FEB REGION: ALL	
1)	Application Number: APP0150673	2)	Gazette Number: LGKZNG46-2023-FEB	
3)	Applicant: PB NZAMA ID NO. 6904155901082 Association: VULAMEHLO TAXI OWNERS ASSOCIATION	4)	Applicant Address: WARD 19 DUDUDU SCOTTSBURGH 4180	
5)	Existing Licence Holder: NOT APPLICABLE ID NO. NOT APPLICABLE	6)	Existing Licence Holder Address: NOT APPLICABLE	
7)	Type of application: NEW OPERATING LICENCE	8)	Operating Licence Number: NOTAVAILABLE	
9)	Vehicle Type: MINIBUS	10)	1 X 15 (SEATED) + 0 (STANDING)	
11)	Region: UGU-OGWINI			
12.1	1 22067422066000055312 - MKHUNYA TO UMZINTO FROM ALL PICK-UP POINTS ALONG ALL MARKED AND UNMARKED ROARDS PROCEED ALONG P197/ 3 TURN BACK AT AMANDAWE JUCTION CORNER OF P197/ 3 AND P188 THEN PROCEED ALONG P197/ 3 UNTIL ARRIVING AT A DESTINATION POINT. REVERSE ROUTE: FROM THE TAXI RANK IN UMZINTO DRIVE BACKWARDS THEN PROCEED ALONG TO ALL THE PICK-UP POINTS.			
12.2	FROM AMANDAWE JUCTION TAXI RANK PROCEED ALONG R102/ P188 TURN RIGHT INTO R102 SCOTTBURGH DIRECTION THEN LEFT AIRTH STREET THEN PARK IN THE TAXI RANK IN SCOTTBURGH. REVERSE ROUTE: FOR PURPOSE OF SETTING DOWN PASSENGERS WHOSE DESTINATION POINTS IS PARK RYNE, PROCEED ALONG AIRTH STREET TOWARDS SCOTT STREET TRAFFIC CIRCLE THEN DRIVE BACK INTO AIRTH STREET AND DRIVE STRAIGHT THEN TURN LEFT INTO R102 AND FOLLOW THE SAME FOR WARS ROUTE IN REVERSE, AS STATED ABOVE IN 12. THE DIRECTION WILL LEAD BACK TO THE STARTING POINT IN AMANDAWE JUNCTION. TO PARK RYNE, PROCEED LEFT ALONG R102 AND DRIVE STRAIGHT INTO PARK RYNE TAXI RANK ON THE LEFT HAND SIDE. AFTER SETTING DOWN			
12.3	PASSENGERS USING THE ROAD R102 TO THE STARTING POINT. 2206SP2206SH10055299 - AMAHLONGWA TO SCOTTBURGH FORM PICK-UP POINTS IN AMAHLONGWA RURAL AREA ALONG ALL U LEFT INTO ROAD NUMBER P188 BECOMING R102 SCOTTBURGH DIRI DESTINATION POINTS REVERSE ROUTE: SAME AS THE REVERSE ROUTE IN 12 ABOVE, THEN ALONG ROAD NI ROUTES WHICJ WERE USE IN 12 ABOVE.	ECTION THEN F	FOLLOW THR ROUTE AS STATED IN ROUTE 12 ABOVE TO BOTH	

		transport		GAZETTE
2		Department:		LGKZNG46-2023-FEB
		Transport		REGION: ALL
	SULL	Province of KwaZulu-Natal		
1)	••	nber: APP0150674	2)	Gazette Number: LGKZNG46-2023-FEB
3)	Applicant: SB M ID NO. 91030655		4)	Applicant Address: P.O BOX 14005
	Association: BA	MBANANI TAXI ASSOCIATION(KZN)		MARGATE
5)	Existing Licence ID NO. NOT APP	e Holder: NOT APPLICABLE PLICABLE	6)	4275 Existing Licence Holder Address: NOT APPLICABLE
7)	Type of applicat	tion: NEW OPERATING LICENCE	8)	Operating Licence Number: NOTAVAILABLE
9)	Vehicle Type: M		10)	1 X 15 (SEATED) + 0 (STANDING)
11)	Region: UGU-O			
12.1	PORT EDWARD GCILIMA AND TO STORE D1095 G LEFT TO D1092	OWARDS MARGATE TAXI RANK PROCEED WITH RAVEL XOLO SERVICE GRAVEL ROAD PROCEI	REA, PORT EDWARD / H GRAVEL ROAD -PEN ED ALONG TOWARDS KA TAXI RANK, TURN F	IZINGOLWENI TAR ROAD, TURN RIGHT PENDUKA TOWARDS DUKA MANZAMHLOPHE GRAVEL ROAD PROCEED PASS JABULANI GDILIMA, KWAMKHIZA STORE - DROP OFF AND PICK UP TURN RIGHT - OKHUSHWINI GRAVEL ROAD - THOKOTHE ROAD - SERVICE
12.2	2206EO2206EZ0	0194263 - GCILIMA TO MARGATE GCILIMA TAX	I RANK.	
	D203- BHOKODI TURN LEFT R61	SA, STOP AT MHLABULUNGILE SCHOOL, THAN	DOKUHLE STORE/SHA	DL PICK UP DROP OFF MQADI STOPPING ZONE, TURN RIGHT KA STORE DROP OFF AND PICK UP, PROCEED ALONG D203, RIGHT AT ALFORD AVENUE, TURN LEFT IN MARINE DRIVE, TURN
12.3	2206EO2206EZ0	0194265 - 8.GCILIMA ROUTE TO MARGATE.		
	FROM GCILIMA TAXI RANK, GCILIMA ROAD, MARGATE SERVICE TURN LEFT NKAMPINI MBAMBI HIGH SCHOOL PICK UP AND DROP OFF, MQADI STOPPING ZONE TURN RIGHT D203 BHOKODISA, STOP AT MHLABULUNGLE SCHOOL, THANDOKUHLE / SHAKA STORE DROP OFF AND PICK UP, PROCEED ALONG D203, TURN LEFT AT R61 TOWARDS MARGATE, TURN LEFT AT RAMSGATE TURN OFF, TURN LEFT IN MARINE DRIVE, TURN RIGHT INTO EMOYENI TAXI RANK, AND RETURN OPPOSITE ROUTE BACK.			
12.4	2206EV2206EZ0	0055166 - GCILIMA TO MARGATE		
	ZONE, TURN RIC D203, TURN LEF	GHT D203 - BHODISA, STOP AT MHLABULUNGIL	LE SCHOOL, THANDOK	IBAMBI HIGH SCHOOL PICK UP AND DROP OFF, MQADI STOPPING UHLE / SHAKA STORE DROP OFF AND PICK UP PROCEED ALONG FURN RIGHT AT ALFORD AVENUE, TURN LEFT IN MARINE DRIVE,
12.5	2206EV2206EZ0	0194264 - MVUTSHINI TO MARGATE.		
	D1091 AT BANG RIGHT INTO FAS	UNI STORE PICK UP BANGUNI STORE, PROCEI	ED THEN TURN LEFT I DROP OFF RAMSGATE	NKUNTSHANE PICK UP AT MBHELE BUS STOP, TURN RIGHT TO VITO GRAVEL ROAD OATLANDS TOWARDS GAMALAKHE, TURN TURN LEFT WITH R620 TO MARGATE-PROCEED WITH MARINE
12.6	FROM MARGATI SOUTHBROOM, AT GCILIMA PHA	TURN RIGHT INTO BUSHY VALE NO.1 PROCEE ATHWA HIGH SCHOOL, TURN ON THE R102MAF KE RAMSGATE TURN OFF ON TOLL ROAD, TUR	D ON GRAVEL ROAD (RINA BEACH, PICK AND	51 TOWARDS RAMSGATE, USE OLD RAMSGATE ROAD - ROAD AT COME OUT AT BUSHY VALE NO.3 D337 - MARINA BEACH, PICK UP D DROP OFF ZONE AT SOUTHBROOM, TURN LEFT ON THE R102 TO AVENUE, TURN LEFT IN R61 MARINE DRIVE TURN RIGHT INTO
12.7	2206EZ22067A0	0055168 - MVUSHINI TO MARGATE		
	GRAVEL ROAD - INTO GRAVEL R STOP AT MBHEL	- OATSLANDS - TOWARDS GAMALAKHE, TURN .OAD, PICK UP AND DROP OFF AT THE STAR P(RIGHT INTO D1097,TU DINTS RANK, MVUTSH	NE DRIVE ,TURN RIGHT INTO FASCADALE ROAD TURN RIGHT INTO RN LEFT INTO D1091 AT BUNGANI STORE PROCEED STRAIGHT INI STOP - OFF AND PICK UP, WILTON ROAD - PROCEED LEFT ANE ROAD GRAVEL ,TURN AROUND AT MANKUTSHANE RANK
12.8	2206FG21008S1	0055171 - PORT EDWARD TO PORT SHEPSTON	IE	
	DRIVE - GOLDEN SEA PROCEED I WITH MARINE D MCDONALDS FA INTERSECTION,	N MOON, DROP OFF IN MARINE DRIVE - UVONO MARINE DRIVE R61 TOWARDS SHELLY BEACH, RIVE, STOP AND PICK UP IN MARINE DRIVE (O RM, STOP AND DROP OFF AT PORT SHEPSTO TURN LEFT IN BAZELY ROAD, TURN LEFT IN C	GO BUS STOP UVONG , STOP AT ABRIE SPIE LD DRIVE-IN), PROCE NE TECHNIKON PROC CONNER STREET, TUR	VE TOWARDS SHELLEY BEACH, MANABA PICK UP ON MARINE D - MARINE DRIVE PICK UP AND DROP OFF AT ST. MICHAEL-ON- S MARINE DRIVE AT PICK UP AND DROP OFF ZONE PROCEED ED WITH MARINE DRIVE-PICK UP AND DROP OFF AT OLD EED WITH THE R&I - TURN RIGHT AT QUARRY ROAD N RIGHT IN MCARTHUR STREET, TURN RIGHT IN DENNIS D PORT SHEPSTONE TAXI RANK SAME ROUTE BACK.
12.9	2206FG22067A0	0194261 - PORT EDWARD TO PORT SHEPSTON	IE	
	PICK UP AND DF DROP OFF MAR ALFORD ROAD / STOP, PROCEEI AT ST MICHAELS DONALDS FARM LEFT IN BAZLEY RYDER STREET	ROP OFF AT MUNSTER, PROCEED TO TRAFALC INA BEACH PROCEED TOWARDS SOUTHBROC AND TURN RIGHT WITH ALFORD TO R620, PRO D WITH MARINE DRIVE UVONGO PICK UP AND S, PROCEED TO SHELLY BEACH STOP AT ABR I STOP AND DROP OFF PORT SHEPSTONE TEC ROAD TURN LEFT INTO CORNNER ROAD TUR	GAR PICK UP AND DRO M BUS STOP PICK UP CEED WITH R620 MAR DROP OFF UVONGO I SPIES PICK UP AND I SHISPICK UP AND I CHNIKON PROCEED W N RIGHT IN MC ARTHU	N LEFT TO R61 AND PROCEED WITH R61 TOWARDS MUNSTER POF AND PROCEED STRAIGHT WITH R61, TURN LEFT TO INE DRIVE TO MANABA PICK UP AND DROP OFF AT MANABA BUS BUS STOP, PROCEED TO ST MICHAELS PICK UP AND DROP OFF PROCEED WITH MARINE DRIVE TOWARDS MC ITH R61TURN RIGHT AT QUARRY ROAD INTERSECTION TURN JR STREET TURN RIGHT IN DENNIS SHEPSTONE TURN LEFT IN ME ROUTE BACK TO PORT EDWARD.(CHANGE OF STARTING

transport GAZETTE Department: LGKZNG46-2023-FEB Transport **REGION: ALL** Province of KwaZulu-Natal 2206FG2206EZ00055162 - MARGATE TO PORT EDWARD 12.10 FROM MARGATE TAXI RANK TURN LEFT TO MARINE DRIVE, PICK UP AT VILLA DEL SOL, TURN RIGHT ALFORD AVENUE 61 - TURN LEFT R61 TOLL ROAD, PROCEED WITH TOLL THROUGH SOUTHBHROOM, PICK UP AND DROP OFF SOUTHBROOM, PROCEED ALONG R620 TOWARDS PORT EDWARD, PICK UP AND DROPOFF AT SAN LAMBER, PROCEED ON THE R620 TOWARDS TRAFALGAR, PICK AND DROP OFF AT TRAFALGAR PROCEED ON THE R620 TOWARDS MUNSTER, PICK UP AND DROP OFF AT MUNSTER, PROCEED ON THE R620 PICK UP AND DROP OFF AT IZINGOLWENI TURN OFF, PROCEED R620 TOWARDS PORT EDWARDS SAME ROUTE BACK TO MARGATE 12.11 2206FG2206FK00055163 - 2. PORT EDWARD /IZINGOLWENI/BRAEMER/MARGATE ROUTE FROM BRAEMAR ROAD, IZINGOLWENI, PORT EDWARD, TURN LEFT INTO BRAEMAR ROAD, PROCEED ALONG BRAEMAR ROAD TOWARDS IZINGOLWENI, TURN RIGHT - GRAVEL ROAD BRAEMAR/ NZIMANDE ROAD, ENKONENI STORE-DROP OFF AND PICK UP, PROCEED ALONG GRAVEL ROAD- ENKOMENI TOWARDS NZIMANDE, PROCEED ALONG PASS ENTABENI SCHOOL, PROCEED SOMBISI STORE, TURN LEFT D861 TO WOZA PROCEED TO BAMBULA TAXI RANK TONGAAT ROAD TOWARDS PORT EDWARD PROCEED PAST TONGASI SCHOOL, TONGASI TAXI RANK,BALUNA ROAD TURN RIGHT TOWARDS PORT EDWARD TAXI RANK SAME ROUTE BACK 12.12 2206FG2206FQ00055164 - PORT EDWARD TO WOZA 2206F020065104 - PORT EDWARD TO WOZA FROM PORT EDWARD TAXI RANK TURN RIGHT INTO MAIN ROAD ROBOTS PROCEED R61 TOLL TOWARDS MARGATE, PROCEED R61 PAST PALM BEACH, TURN LEFT TOWARDS IZINGOLWENI, NZIMAKWE ROAD - TAR ROAD PROCEED TO THE OLD MUNSTER ROAD – MUNSTER SHOPPING CENTRE, TURN RIGHT INTO IZINGOLWENI GRAVEL ROAD PASS JERICO STORE, PICK UP AND DROP OFF AT GATE STORE, TONGASI ROAD D1097,TURN RIGHT D0861 - WOZA ROAD PROCEED STRAIGHT ALONG WOZA ROAD, TURN LEFT TO PORT EDWARD TAXI RANK. 12.13 2206FG2206LS10055170 - 8. LAMONT ROUTE - MARGATE. FROM MANKUTSHANE RANK, TURN RIGHT GRAVEL ROAD D1091, STOP MONDE HIGH SCHOOL PROCEED ALONG D1091 GRAVEL ROAD, DLAMINI STOP PICK AND DROP OFF,MTHOMBOTHI SCHOOL STOPPING ZONE PROCEED ALONG TO LUDIMOLA CLINIC – PICK AND DROP OFF ZONE, LAMONG BIG STOP - STOP OFF AND PICK UP - DIP TANK, TURN OFF TO SERVICE ROAD NOMWEMBALA, TURN RIGHT TOWARDS SUNDUZA ROAD PROCEED STRAIGHT WITH DINGSTONE GRAVEL ROAD, TURN AROUND AT SUNDUZA TAXI RANK USE THE SAME ROUTE BACK TO MARGATE TAXI RANK AND RETURN 12.14 2206FG220BGG00194259 - PORT EDWARD TO WOZA / NZIMAKWE ROUTE. FROM PORT EDWARD TAXI RANK TURN RIGHT INTO MAIN ROAD ROBOT, PROCEED R61 TOLL TOWARDS MARGATE , PROCEED R61 PALM BEACH. TURN LEFT TOWARDS IZINGOLWENI. NZIMAKWE ROAD --- TARR ROAD, PROCEED TO MUNSTER ROAD /MUNSTER SHOPPING CENTRE, TURN RIGHT INTO IZINGOLWENI GRAVEL ROAD PASS JERICHO STORE PICK UP AND DROP OFF AT GATE STORE, THONGASI ROAD D1097, TURN RIGHT D0861-WOZA ROAD, PROCEED STRAIGHT ALONG WOZA ROADD, TURN LEFT TO PORT EDWARD TAXI RANK. 12.15 2206FG220BGG00194260 - PORT EDWARD - XOLO/ GCILIMA ROUTE FROM PORT EDWARD / XOLO/ GCILIMA ROUTEPORT EDWARD TAXI RANK TOWARDS XOLO ROUTE TRIBAL AREA, PORT EDWARD/ IZINGOLWENI TARR ROAD, TURN RIGHT PENDUKA TOWARDS GCILIMA AND MARGATE TAXI RANK, PROCEED WITH GRAVEL ROAD --- PENDUKA MANZAMHLOPHE GRAVEL ROAD, PROCEED PASS JABULANI STORE DI995 GRAVEL XOLO SERVICE GRAVEL ROAD, PROCEED ALONG TOWARDS GCILIMA, KWA MKHIZE STORE ? DROP OFF AND PICK UP, TURN LEFT TO D1092 NKOTHANENI, TURN AROUND AT NKOTHANENI/THUTHUKA TAXI RANK, TURN RIGHT OKHUSHWINI GRAVEL ROAD, THOKOTHE ROAD SERVICE DELIHLAZO TAXI RANK, TURN AROUND SAME BACK. 12.16 220BGG2206EZ00194262 - PORT EDWARD TO MARGATE FROM PORT EDWARD TAXI RANK TURN RIGHT TO THE ROBOT, AT THE ROBOT TURN LEFT TO R61 AND PROCEED WITH R61 TOWARDS MUNSTER PICK UP AND DROP OFF AT MUNSTER, PROCEED TO TRAFALGAR PICK UP AND DROP OFF AND PROCEED TOWARDS SAN LAMEER PICK UP AND DROP OFF MARINA BEACH PROCEED TOWARDS. SOUTHBROOM BUS STOP PICK UP AND DROP OFF, PROCEED STRAIGHT WITH R61, TURN LEFT TO ALFORD ROAD AND TURN RIGHT WITH ALFORD TO R620, PROCEED WITH R620 TO EMOYENI TAXI RANK, SAME ROUTE BACK TO THE RANK. 12.17 220BGG2206EG00194258 - PORT EDWARD / BRAEMAR/IZINGOI WENI/ MARGATE ROUTE STARTING POINT – BREAMER ROAD, IZINGOLWENI, PORT EDWARD TURN LEFT INTO BREAMER ROAD. PROCEED ALONG BREAMER ROAD TOWARDS IZINGOLWENI, TURN RIGHT- GRAVEL ROAD BREAMER /NZIMAKWE ROAD, ENKONENI STORE- DROP OFF AND PICK UP, PROCEED ALONG GRAVEL ROAD – ENKONENI TOWARDS NZIMAKWE, PROCEED ALONG, PASS ENTABENI SCHOOL, PROCEED SOMPISI STORE, TURN LEFT D861 TO WOZA, PROCEED TO BHAMBULA TAXI RANK, THONGASI ROAD TOWARDS PORT EDWARD, PROCEED PASS THONGASI SCHOOL, THONGASI TAXI RANK, BALULA ROAD, TURN RIGHT TOWARDS PORT EDWARD TAXI RANK, SAME ROUTINE BACK. 12.18 220BGY2206E700194266 - LAMONT ROUTE- MARGATE FROM MANKUNTSHANE RANK, TURN RIGHT GRAVEL ROAD D1091, STOP MLONDE HIGH SCHOOL, PROCEED ALONG D1091 GRAVEL ROAD, DLAMINI STOP PICK UP AND DROP OFF, MTHOMBOTHI SCHOOL STOPPING ZONE, PROCEED ALONG TO LUDIMALA CLINIC --- PICK UP AND DROP OFF ZONE, LAMONT BIG STOP ? DROP OFF AND PICK UP ? DIP TANK, TURN OFF TO SERVICE ROAD NGWEMABALA, TURN TOWARDS SUNDUZA TAXI RANK. USE THE SAME ROUTE BACK TO MARGATE TAXI RANK AND RETURN. KZPRERC2807320 - PORT EDWARD TO WOZA (ALTERNATIVE ROUTE) FROM WOZA NKONENI SPORTS FIELD PROCEED TO WOZA PICK AND DROP OFF KWANDELU, PROCEED TO MSINSINI PICK AND DROP OFF, PROCEED ALONG D0861 TURN LEFT P69 DROP OFF KWAMHAMBULA, TURN RIGHT D1097, PROCEED ALONG PICK AND DROP AT THONGATHI BUS STOP, TURN RIGHT INTO R61, PROCEED TO LEISURE BAY PICK AND DROP, THEN PROCEED TO PORT EDWARD AT THE ROBOT TURN RIGHT TO IZINGOLWENI AND 12.19 TURN LEFT TO PORT EDWARD TAXI RANK AND RETURN BACK USING THE SAME ROUTE KZPRERC2807369 - PHENDUKA TO MARGATE FROM PHENDUKA PICK AND DROP ESIDODANENI, PROCEED ALONG WITH P732 PICK AND DROP AT MANZAMHLOPHE MPCC, PROCEED PICK AND DROP AT THOKOTHE, PROCEED PASS OKHUSHWINI, PROCEED PICK AND DROP THOLOTHE, PROCEED PICK AND DROP OFF JABULA INN, PROCEED PICK AND DROP TO SOUTHBROOM, TURN LEFT WITH R620 PICK UP AND DROP OFF AT PISTOL SALOON, PROCEED TO RAMSGATE BUS STOP PICK AND DROP, TURN RIGHT TO EMOYENI CENTRE TAXI RANK AND RETURN BACK USING THE SAME ROUTE. 12.20 12.21 KZPRERC2807418 - BRAEMAR TO MARGATE KZPRERC2807418 - BKAEMAAR TO MARGATE FROM BRAEMAR STORE TURN RIGHT TO IZINGOLWENI ROAD, TURN LEFT INTO P69 PICK UP AND DROP OFF AT GATE STORE, PROCEED TO MUNSTER ROAD, T JUNCTION TURN LEFT OR RIGHT TO MUNSTER PICK AND DROP AT MUNSTER SHOPPING CENTER, THEN TURN LEFT INTO R61 BOTH JOIN R61, PROCEED PICK AND DROP PASS TRAFALGAR, SAN-LAMEER, PROCEED PICK AND DROP MARINA BEACH, SOUTHBROOM, PROCEED WITH R61 PICK AND DROP, RAMSGATE NORTH OFF RAMP PASS ALFORD ROAD, TURN LEFT INTO R620 PICK AND DROP AT RAMSGATE NORTH BUS STOP, PROCEED AND TURN RIGHT EMOYENI CENTRE TAXI RANK AND RETURN BACK USING THE SAME ROUTE 12.22 KZPRERC2807467 - NKONENI TO MARGATE AZPRENZ20/7407 - INCOMENT TO MARGATE FROM INKONENT OPPOSITE INKONENI SPORT FIELD PROCEED WITH D0861 PICK AND DROP KWANDELU, PROCEED MSINSINI TURN LEFT INTO P69 DROP OFF BHAMBULA TAXI RANK, PROCEED PICK AND DROP AT GATE STORE, PROCEED TO MUNSTER SHOPPING CENTRE, TURN LEFT INTO R61 PROCEED PICK AND DROP TRAFALGAR, PROCEED PICK AND DROP SAN-LAMEER, PROCEED PICK AND DROP MARINA BEACH, PROCEED PICK AND DROP OFF SOUTH BROOM, TURN LEFT R620 PICK AND DROP PISTOL SALOON, THEN PROCEED PICK AND DROP AT RAMSGATE BUS STOP, THEN PROCEED AND TURN RIGHT INTO EMOYENI CENTRE (MARGATE) TAXI RANK AND RETURN BACK USING THE SAME ROUTE 12.23 KZPRERC2807516 - KWALATSHODA TO MARGATE NET NEUCONTRACTOR NOT A CONTRACT OF A CONTRACT ON A CONTRACT OF A CONTRACT RAMSGATE BUS STOP PROCEED AND TURN RIGHT MARGATE/EMOYENI CENTRE TAXI RANK AND RETURN BACK USING THE SAME ROUTE



		transport Department: Transport Province of KwaZulu-Natal		GAZETTE LGKZNG46-2023-FEB REGION: ALL
1)	Application Nun	nber: APP0150675	2)	Gazette Number: LGKZNG46-2023-FEB
3)	Applicant: PS D ID NO. 69020854 Association: BE		4)	Applicant Address: P O BOX 397 BERGVILLE
5)	Existing Licence ID NO. NOT APP	P Holder: NOT APPLICABLE LICABLE	6)	3350 Existing Licence Holder Address: NOT APPLICABLE
7)	Type of applicat	ion: NEW OPERATING LICENCE	8)	Operating Licence Number: NOTAVAILABLE
9)	Vehicle Type: M	INIBUS	10)	1 X 15 (SEATED) + 0 (STANDING)
11)	Region: UTHUK	ELA		
12.1	I 21001911008Z10047652 - BERGVILLE TO JOHANNESBURG FROM BERGVILLE TAXI RANK, STRAIGHT WITH HIGH STREET, TURN LEFT TO SHARRAT STREET, TURN RIGHT TO TATHAM ROAD, TURN TO KINGSWAY, AND TURN RIGHT TO P340. TURN RIGHT TO R74, TURN RIGHT TO N5, TURN LEFT N3, STRAIGHT JOIN M2, LEFT TO HORROW ROAD, LEFT TO UNDERSON STREET, RIGHT TO VON WILLEG, TURN LEFT TO JEPPE STREET,RIGHT INTO RISSIK STREET, TURN RIGHT TO DEVILLIERS STREET, STRAIGHT TO PARK CITY TAXI RANK IN JOHANNESBURG AND DIRECT AND RETURN TO THE SAME ROUTE.			
12.2	FROM BERGVILL RIGHT INTO KIN		N LEFT INTO P	NTO SHARRAT STREET, TURN RIGHT INTO TATHAM ROAD, TURN 110, TURN RIGHT INTO N11-1, TURN LEFT INTO MURCHISON NN RIGHT INTO LADYSMITH TAXI RANK.
12.3	FROM ROCKDAL	047613 - ROCKDALE TO BERGVILLE .E TAXI RANK, STRAIGHT WITH P722, TURN LEFT TO P. TURN LEFT TO WEST STREET, TURN LEFT TO BERGVI		N RIGHT TO P304, TURN RIGHT TO KINGSWAY, TURN RIGHT TO K AND RETURN.

5	transport		GAZETTE	
	Transport		LGKZNG46-2023-FEB	
	Province of KwaZulu-Natal		REGION: ALL	
1)	Application Number: APP0150681	2)	Gazette Number: LGKZNG46-2023-FEB	
3)	Applicant: DV HLONGWA ID NO. 8410275202086 Association: IZINGOLWENI TAXI OWNERS ASSOCIATION	4)	Applicant Address: P O BOX 134 IZINGOLWENI	
5)	Existing Licence Holder: NOT APPLICABLE ID NO. NOT APPLICABLE	6)	4260 Existing Licence Holder Address: NOT APPLICABLE	
7)	Type of application: NEW OPERATING LICENCE	8)	Operating Licence Number: NOTAVAILABLE	
9)	Vehicle Type: MINIBUS	10)	1 X 15 (SEATED) + 0 (STANDING)	
11)	Region: UGU-OGWINI			
12.1	21008S21004R10050684 - IZINGOLWENI TO DURBAN			
	FROM APPROVED TAXI RANK IN IZINGOLWENI, TURN LEFT INTO N2-22, RANK. OFFLOAD, LOAD AND RETURN ALONG THE FORWARD ROUTE IN		EFT INTO M4. PROCEED ALONG M4 TO DURBAN APPROVED TAXI	
12.2	21008S21008S00050687 - IZINGOLWENI TO EDEN STORE			
	FROM IZINGOLWENI TAXI RANK TAKE P284 TO EDEN STORE APPROVE REVERSE.	D TAXI RANK	C. OFFLOAD, LOAD AND RETURN ALONG THE FORWARD ROUTE IN	
12.3	21008S21008S00050709 - IZINGOLWENI RURAL TO HARDING			
	FROM IZINGOLWENI TAXI RANK TURN LEFT TO N2-22.PROCEED ALONG FORWARD ROUTE IN REVERSE.	G N2-22 INTO	HARDING TAXI RANK.OFFLOAD, LOAD AND RETURN ALONG THE	
12.4	21008S21008S00050719 - IZINGOLWENI TO MARGATE			
	FROM IZINGOLWENI TAXI RANK TAKE P284 AND TURN LEFT TO P732 AI ROUTE.	ND STRAIGH	T TO MARGATE TAXI RANK AND RETURN ALONG THE SAME	
12.5	21008S21008S00050732 - FROM IZINGOLWENI TAXI RANK TAKE P284, TI RETURN ALONG THE FORWARD ROUTE IN REVERSE.	URN LEFT TO) P57 ROAD AND INTO BIZANA TAXI RANK. OFFLOAD, LOAD AND	
12.6	21008S21008S00050736 - IZINGOLWENI TO ORIBI FLATS			
	FROM IZINGOLWENI TAXI RANK TURN TO N2-22 ORIBI FLATS AND RETU		THE SAME ROUTE.	
12.7	21008S21008S00050769 - IZINGOLWENI TO THONJENI / MAHLABATHINI.			
	FROM IZINGOLWENI TAXI RANK, TURN LEFT TO N2-22, TURN RIGHT TO	D860 TO TH	ONJENI / MAHLABATHINI AND RETURN ALONG THE SAME ROUTE.	
12.8	21008S21008S00050773 - IZINGOLWENI TO THUNGWA TAXI RANK.			
	FROM IZINGOLWENI TAXI RANK TURN LEFT TO N2-22, TURN RIGHT TO FORWARD ROUTE IN REVERSE.		IUNGWA TAXI RANK. OFFLOAD, LOAD AND RETURN ALONG THE	
12.9	21008S2100HE10050765 - IZINGOLWENI TO PORT SHEPSTONE TAXI RA	NK.		
	FROM IZINGOLWENI TAXI RANK TAKE P284, THEN TURN LEFT TO N2-22 STRAIGHT THROUGH TO PORT SHEPSTONE TAXI RANK AND RETURN ALONG THE SAME ROUTE.			
12.10	22064C2206LS10050681 - IZINGOLWENI TO CHIBINI			
	FROM APPROVED TAXI RANK IN IZINGOLWENI TURN RIGHT INTO P284, RETURN ALONG THE FORWARD ROUTE IN REVERSE.	INTO N2,TUF	N LEFT INTO P58, TO CHIBINI TAXI RANK. OFF LOAD, LOAD AND	
12.11	2209WC2209WC00050609 - IZINGOLWENI TO GCILIMA BAMBULA			
	FROM APPROVED TAXI RANK IN IZINGOLWENI, INTO P284. PROCEED A P732 ROAD TO GCILIMA TAXI RANK, OFFLOAD, LOAD AND RETURN ALC			

1		transport		GAZETTE
2		Transport		LGKZNG46-2023-FEB
	Stationer Station	Province of KwaZulu-Natal		REGION: ALL
1)	Application Nur	nber: APP0150684	2)	Gazette Number: LGKZNG46-2023-FEB
3)	Applicant: IT MI ID NO. 80050755 Association: MT		4)	Applicant Address: P.O BOX 707 HIBBERDENE 4220
5)	Existing Licence ID NO. NOT APP	e Holder: NOT APPLICABLE PLICABLE	6)	Existing Licence Holder Address: NOT APPLICABLE
7)	Type of applicat	tion: NEW OPERATING LICENCE	8)	Operating Licence Number: NOTAVAILABLE
9) 11)	Vehicle Type: M Region: UGU-O		10)	1 X 15 (SEATED) + 0 (STANDING)
12.1	22064C21004R1	0049099 - MTWALUME TO DURBAN METRO		
	MOORE ROAD C		NTO ETNA LANE A	NG THE N2, INTO M4 (ALBERT LUTHULI FREEWAY), LEFT INTO AND PROCEED TO AN APPROVED TAXI RANK AT THE CORNER OF
	STREET, RIGHT AS DESCRIBED	INTO MARKET ROAD, LEFT INTO MOORE ROAD, IN IN 1, TO THE MTWALUME TAXI RANK.		NGATE ROAD, LEFT INTO WARWICK AVENUE, RIGHT INTO ALICE .UTHULI FREEWAY) ALONG THE M4, INTO THE M2 AND PROCEED
12.2		0049100 - MTWALUME TO PORT SHEPSTONE		
	RANK (DROP AN		AIN ROAD, TURN R	HEPSTONE AND HIBBERDENE) LEFT INTO HIBBERDENE SPAR TAXI RIGHT INTO BAISLY STREET, RIGHT INTO CONNOR STREET, LEFT SHEPSTONE TAXI RANK.
		DAD, RIGHT INTO ANGLICAN CHURCH ROAD, LEFT	INTO NELSON MA	NDELA AVENUE, RIGHT INTO PORT SHEPSTONE TAXI RANK.
		RGH ROAD INTO INDUSTRIAL AREA, DROP AND PIC	CK AND RETURN I	NTO PORT SHEPSTONE TAXI RANK ALONG THE SAME ROUTE.
	AND INTO ISIPO			KEN STREET LEFT INTO DURBAN OLD MAIN ROAD TO HIBBERDENE AT TURTON INTO MTWALUME TAXI RANK.
		OFU ROAD TO MABHELENI SHAYA MOYA TAXI RAN	K, DROP AND PIC	K UP, AND RETURN TO MTWALUME TAXI RANK.
		, LEFT INTO CONNOR STREET ALONG RIGHT INTO		IGHT INTO PORT SHEPSTONE OLD MAIN ROAD, RIGHT INTO ET INTO PORT SHEPSTONE TAXI RANK AND RETURN ALONG SAME
12.3	22064C22063U0	0047688 - 1.7 FROM MTWALUME TAXI RANK TO UM	ZUMBE	
	STORE PICK AN	ROAD P73 ALONG LEFT TURN INTO PEAKSTONE I D DROP BACK TO MORRISONS CLINIC TAXI RANK RITY TO HIBBERDENE.	D895, ALONG LEF D949 LEFT TURN	T TURN MSWILILI D946, ALONG RETURN FROM KWAHLONGWA INTO ETSHENI D950 PICK AND DROP ALONG KWAHLONGWA
	ALONG KWAHLO	CONNOR STREET ALONG RIGHT TURN TO REYN		ONE OLD MAIN ROAD RIGHT TURN INTO BAISLY STREET ALONG NG LEFT TURN TO PORT SHEPSTONE TAXI RANK.
	RETURN JOURN USE THE SAME	IEY ROUTES AS ABOVE. ALL LOCAL ROUTES DROP AN	ID PICK UPS.	
12.4	22064C22063V00	0047687 - MTWALUME TO HIBBERDENE		
		JME TAXI RANK TO HIBBERDENE LEFT TURN INTO AY ALONG LEFT TURN INTO HIBBERDENE SPAR T.		AIN ROAD, RIGHT TURN INTO MTWALUME STATION 79 RIGHT TURN
12.5		0049101 - MTWALUME TO UMZINTO		
	INTO IFAFA BEA	ME TAXI RANK ALONG ISIPOFU OLD MAIN ROAD T(CH, NO R84 (DROP AND PICK UP) AND RETURN T(ST, RIGHT INTO UMZINTO AND PROCEED TO UMZ) N2 FREEWAY, AI	T INTO MTWALUME STATION, NO 79, LEFT INTO N2 FREEWAY, LEFT LONG N2, LEFT INTO PARK RYNIE AND PROCEED TO UMZINTO
	FROM MTWALUI UMZINTO MAIN	ME TAXI RANK LEFT INTO AND ALONG UMZINTO O ROAD AND PROCEED RIGHT INTO UMZINTO TAXI F		EFT INTO ESPERANZA MAIN ROAD TO UMZINTO, RIGHT INTO
	OR RIGHT INTO PAR PROCEED ALON	RK RYNIE OLD MAIN ROAD AND PROCEED TO SCO IG THE SAME ROUTE TO UMZINTO.	TTBURGH HOSPI	TAL, RIGHT TURN INTO SCOTTBURGH TAXI RANK, DROP OFF, AND
	INTO N2 FREEW ROAD ALONG IS	DAD, R104 FROM UMZINTO, LEFT INTO PARK RYNIE	WALUME WEST S	TO N2 FREEWAY, LEFT INTO IFAFA BEACH, R84 DROP AND RETURN IDE OF MTWALUME R79 LEFT INTO PORT SHESPTONE OLD MAIN
	OR FROM UMZINTO	TAXI RANK ALONG MAIN ROAD RIGHT TURN INTO	HIBBERDENE OL	D MAIN RIGHT INTO MTWALUME TAXI RANK.

		transport Department: Transport Province of KwaZulu-Nata	I	GAZETTE LGKZNG46-2023-FEB REGION: ALL
12.6	2206LS22066V10	0047685 - MTWALUME TO UMZINTO		
	IFAFA BEACH NO		RIGHT TURN INTO MTWALUME STATION NO.79,LI FREEWAY ALONG LEFT TURN INTO PARK RYNIE URN INTO UMZINTO TAXI RANK.	
	-OR-			
	RIGHT INTO UM SCOTTBURGH H	ZINTO MAIN ROAD ALONG RIGHT TUR	ITO OLD MAIN ROAD ALONG LEFT TURN INTO ES N INTO UMZINTO TAXI RANK OR RIGHT TURN INT IRGH HOSPITAL RIGHT TURN INTO SCOTTBURGH O UMZINTO TAXI RANK.	O PARK RYNIE OLD MAIN ROAD ALONG
	BACK INTO N2 F	DAD UMZINTO LEFT TURN INTO PARK	RYNIE ROAD RIGHT TURN INTO N2 FREEWAY ALC RIGHT TURN ALONG MTWALUME 79 LEFT TURN I	
	-OR-			
	RETURN FROM RANK.	UMZINTO TAXI RANK ALONG MAIN RO	AD RIGHT TURN INTO HIBBERDENE OLD MAIN RO	DAD ALONG RIGHT TURNS MTWALUME TAXI
12.7	2206LS22067A10	0047684 - MTWALUME TO PORT SHEPS	STONE	
	DROP AND PICK	UP THEN TURN LEFT INTO PORT SHE LEFT TURN INTO REYNOLD STREET A	ROAD PORT SHEPSTONE AND HIBBERDENE TURI PSTONE OLD MAIN ROAD ALONG RIGHT TURN IN ALONG LEFT TURN INTO NELSON MANDELA AVEN	NTO BAISLY STREET RIGHT TURN INTO CONNOR
	-OR-			
			N CHURCH ROAD ALONG LEFT TURN INTO NELSC I ROAD INTO FACTORIES DROP AND PICK BACK I	

1)	Application Nur	transport Department: Transport Province of KwaZulu-Natal		2)	GAZETTE LGKZNG46-2023-FEB REGION: ALL Gazette Number: LGKZNG46-2023-FEB
3)	Applicant: IT MI ID NO. 8005075	NGUNI		2) 4)	Applicant Address: P.O BOX 707 HIBBERDENE 4220
5)	Existing Licenc ID NO. NOT APP	e Holder: NOT APPLICABLE PLICABLE		6)	Existing Licence Holder Address: NOT APPLICABLE
7)	Type of applica	tion: NEW OPERATING LICENCE		8)	Operating Licence Number: NOTAVAILABLE
9)	Vehicle Type: N			10)	1 X 15 (SEATED) + 0 (STANDING)
11)	Region: UGU-O	GWINI			
12.1	22064C21004R1	0049099 - MTWALUME TO DURBAN METRO			
	MOORE ROAD (, LEFT INTO ETNA L		NG THE N2, INTO M4 (ALBERT LUTHULI FREEWAY), LEFT INTO AND PROCEED TO AN APPROVED TAXI RANK AT THE CORNER OF
	STREET, RIGHT				DNGATE ROAD, LEFT INTO WARWICK AVENUE, RIGHT INTO ALICE LUTHULI FREEWAY) ALONG THE M4, INTO THE M2 AND PROCEED
12.2	22064C2100HE0	0049100 - MTWALUME TO PORT SHEPSTO	NE		
	RANK (DROP AN		OLD MAIN ROAD, T	URN F	SHEPSTONE AND HIBBERDENE) LEFT INTO HIBBERDENE SPAR TAXI RIGHT INTO BAISLY STREET, RIGHT INTO CONNOR STREET, LEFT T SHEPSTONE TAXI RANK.
	ALONG MAIN R	DAD, RIGHT INTO ANGLICAN CHURCH ROA	D, LEFT INTO NELS	ON MA	ANDELA AVENUE, RIGHT INTO PORT SHEPSTONE TAXI RANK.
	OR ALONG MARBU	RGH ROAD INTO INDUSTRIAL AREA, DROP	AND PICK AND RET	URNI	INTO PORT SHEPSTONE TAXI RANK ALONG THE SAME ROUTE.
	AND INTO ISIPC	MANDELA AVENUE RIGHT INTO REYNOLD			KEN STREET LEFT INTO DURBAN OLD MAIN ROAD TO HIBBERDENE I AT TURTON INTO MTWALUME TAXI RANK.
		OFU ROAD TO MABHELENI SHAYA MOYA TA	AXI RANK, DROP AN	ID PIC	CK UP, AND RETURN TO MTWALUME TAXI RANK.
		, LEFT INTO CONNOR STREET ALONG RIG			RIGHT INTO PORT SHEPSTONE OLD MAIN ROAD, RIGHT INTO ET INTO PORT SHEPSTONE TAXI RANK AND RETURN ALONG SAME
12.3	22064C22063U0	0047688 - 1.7 FROM MTWALUME TAXI RANK	K TO UMZUMBE		
	STORE PICK AN				ET TURN MSWILILI D946, ALONG RETURN FROM KWAHLONGWA I INTO ETSHENI D950 PICK AND DROP ALONG KWAHLONGWA
	ALONG KWAHL	O CONNOR STREET ALONG RIGHT TURN T			TONE OLD MAIN ROAD RIGHT TURN INTO BAISLY STREET ALONG DNG LEFT TURN TO PORT SHEPSTONE TAXI RANK.
		ROUTES AS ABOVE. ALL LOCAL ROUTES D	ROP AND PICK UP	S.	
12.4	22064C22063V0	0047687 - MTWALUME TO HIBBERDENE			
12.5	INTO N2 FREEW	UME TAXI RANK TO HIBBERDENE LEFT TUF /AY ALONG LEFT TURN INTO HIBBERDENE 0049101 - MTWALUME TO UMZINTO		DLD M	IAIN ROAD, RIGHT TURN INTO MTWALUME STATION 79 RIGHT TURN
12.5				DIOU	
	INTO IFAFA BEA ALONG R104 W OR	ACH, NO R84 (DROP AND PICK UP) AND RET EST, RIGHT INTO UMZINTO AND PROCEED	TURN TO N2 FREEW TO UMZINTO TAXI I	/AY, A RANK.	
	UMZINTO MAIN OR	ROAD AND PROCEED RIGHT INTO UMZINT	O TAXI RANK.		
	PROCEED ALON	NG THE SAME ROUTE TO UMZINTO.	TO SCOT IBURGH F	IUSPI	ITAL, RIGHT TURN INTO SCOTTBURGH TAXI RANK, DROP OFF, AND
	INTO N2 FREEW ROAD ALONG IS OR	DAD, R104 FROM UMZINTO, LEFT INTO PAF IAY, LEFT INTO UMZUMBE RIGHT TURN ALI SIPOFU ROAD, RIGHT INTO MTWALUME TA:	ONG MTWALUME W XI RANK.	EST S	ITO N2 FREEWAY, LEFT INTO IFAFA BEACH, R84 DROP AND RETURN SIDE OF MTWALUME R79 LEFT INTO PORT SHESPTONE OLD MAIN
		TAXI RANK ALONG MAIN ROAD RIGHT TU	RN INTO HIBBERDE	NE OL	LD MAIN RIGHT INTO MTWALUME TAXI RANK.

		transport Department: Transport Province of KwaZulu-Nata		GAZETTE LGKZNG46-2023-FEB REGION: ALL
12.6	2206LS22066V10	047685 - MTWALUME TO UMZINTO		
	IFAFA BEACH NO		RIGHT TURN INTO MTWALUME STATION NO.79,LI REEWAY ALONG LEFT TURN INTO PARK RYNIE JRN INTO UMZINTO TAXI RANK.	
	-OR-			
	RIGHT INTO UM SCOTTBURGH H	ZINTO MAIN ROAD ALONG RIGHT TUR	TO OLD MAIN ROAD ALONG LEFT TURN INTO ES I INTO UMZINTO TAXI RANK OR RIGHT TURN INT RGH HOSPITAL RIGHT TURN INTO SCOTTBURGH O UMZINTO TAXI RANK.	O PARK RYNIE OLD MAIN ROAD ALONG
	BACK INTO N2 F	AD UMZINTO LEFT TURN INTO PARK	RYNIE ROAD RIGHT TURN INTO N2 FREEWAY ALC RIGHT TURN ALONG MTWALUME 79 LEFT TURN I	
	-OR-			
	RETURN FROM RANK.	JMZINTO TAXI RANK ALONG MAIN RO	AD RIGHT TURN INTO HIBBERDENE OLD MAIN RO	DAD ALONG RIGHT TURNS MTWALUME TAXI
12.7	2206LS22067A10	047684 - MTWALUME TO PORT SHEPS	TONE	
	DROP AND PICK	UP THEN TURN LEFT INTO PORT SHE LEFT TURN INTO REYNOLD STREET A	OAD PORT SHEPSTONE AND HIBBERDENE TURN PSTONE OLD MAIN ROAD ALONG RIGHT TURN IN LONG LEFT TURN INTO NELSON MANDELA AVEN	ITO BAISLY STREET RIGHT TURN INTO CONNOR
	-OR-			
			CHURCH ROAD ALONG LEFT TURN INTO NELSC ROAD INTO FACTORIES DROP AND PICK BACK I	

		transport Department: Transport Province of KwaZulu-Natal		GAZETTE LGKZNG46-2023-FEB REGION: ALL
	Annie stien Nu			Constant Number LOKZNO 40 2022 FED
1) 3)	Applicant: IT MI ID NO. 8005075		2) 4)	Gazette Number: LGKZNG46-2023-FEB Applicant Address: P.O BOX 707 HIBBERDENE 4220
5)	Existing Licenc ID NO. NOT APP	e Holder: NOT APPLICABLE PLICABLE	6)	Existing Licence Holder Address: NOT APPLICABLE
7)		tion: NEW OPERATING LICENCE	8)	Operating Licence Number: NOTAVAILABLE
9) 11)	Vehicle Type: M Region: UGU-O		10)	1 X 15 (SEATED) + 0 (STANDING)
, 12.1	22064C21004R1	0049099 - MTWALUME TO DURBAN METRO		
	FROM MTWALU MOORE ROAD (CANONGATE R FROM AN APPR STREET, RIGHT	ME TAXI RANK, TURTON, ALONG ISIPOFU ROAD UP OFF-RAMP, RIGHT INTO WARWICK AVENUE, LEFT IN OAD AND WARWICK AVENUE AND RETURN AS PER 1	FO ETNA LANE A 1.1. ENUE AND CAOP	IG THE N2, INTO M4 (ALBERT LUTHULI FREEWAY), LEFT INTO ND PROCEED TO AN APPROVED TAXI RANK AT THE CORNER OF NGATE ROAD, LEFT INTO WARWICK AVENUE, RIGHT INTO ALICE UTHULI FREEWAY) ALONG THE M4, INTO THE M2 AND PROCEED
12.2	22064C2100HE0	00049100 - MTWALUME TO PORT SHEPSTONE		
	FROM MTWALUME TAXI RANK, ALONG ISIPOFU ROAD TO OLD MAIN ROAD (PORT SHEPSTONE AND HIBBERDENE) LEFT INTO HIBBERDENE SPAR RANK (DROP AND PICK UP) LEFT INTO PORT SHEPSTONE OLD MAIN ROAD, TURN RIGHT INTO BAISLY STREET, RIGHT INTO CONNOR STREET, LE INTO REYNOLD STREET, LEFT INTO NELSON MANDELA AVENUE, RIGHT INTO PORT SHEPSTONE TAXI RANK. OR ALONG MAIN ROAD, RIGHT INTO ANGLICAN CHURCH ROAD, LEFT INTO NELSON MANDELA AVENUE, RIGHT INTO PORT SHEPSTONE TAXI RANK. OR ALONG MARBURGH ROAD INTO INDUSTRIAL AREA, DROP AND PICK AND RETURN INTO PORT SHEPSTONE TAXI RANK ALONG THE SAME ROUTE. RETURN JOURNEY ALONG NELSON MANDELA AVENUE RIGHT INTO REYNOLD STREET, LEFT INTO ACKEN STREET LEFT INTO DURBAN OLD MAIN ROAD TO HIBBERD AND INTO ISIPOFU OLD MAIN ROAD TO UMZUMBE MAGESTERIAL DISTRICT COURT AT TURTON INTO MTWALUME TAXI RANK. OR			
	OR FROM MTWALU	I, LEFT INTO CONNOR STREET ALONG RIGHT INTO F	ORITY ROAD, RI	GHT INTO PORT SHEPSTONE OLD MAIN ROAD, RIGHT INTO T INTO PORT SHEPSTONE TAXI RANK AND RETURN ALONG SAME
12.3		0047688 - 1.7 FROM MTWALUME TAXI RANK TO UMZI	JMBE	
	ALONG ISIPOFU ROAD P73 ALONG LEFT TURN INTO PEAKSTONE D895, ALONG LEFT TURN MSWILILI D946, ALONG RETURN FROM KWAHLONGWA STORE PICK AND DROP BACK TO MORRISONS CLINIC TAXI RANK D949 LEFT TURN INTO ETSHENI D950 PICK AND DROP ALONG KWAHLONGWA TRIBAL AUTHORITY TO HIBBERDENE. -OR- ALONG KWAHLONGWA TRIBAL AUTHORITY ROAD RIGHT TURN INTO PORT SHEPSTONE OLD MAIN ROAD RIGHT TURN INTO BAISLY STREET ALON LEFT TURN INTO CONNOR STREET ALONG RIGHT TURN TO REYNOLD STREET ALONG LEFT TURN TO PORT SHEPSTONE TAXI RANK. RETURN JOURNEY			
12.4		ROUTES AS ABOVE. ALL LOCAL ROUTES DROP AND 0047687 - MTWALUME TO HIBBERDENE		
	ALONG MTWAL			IN ROAD, RIGHT TURN INTO MTWALUME STATION 79 RIGHT TURN
12.5	22064C22066V1	0049101 - MTWALUME TO UMZINTO		
	INTO IFAFA BEA ALONG R104 WI OR FROM MTWALU UMZINTO MAIN OR RIGHT INTO PAI PROCEED ALON RETURN JOURN	ACH, NO R84 (DROP AND PICK UP) AND RETURN TO I EST, RIGHT INTO UMZINTO AND PROCEED TO UMZIN ME TAXI RANK LEFT INTO AND ALONG UMZINTO OLI ROAD AND PROCEED RIGHT INTO UMZINTO TAXI RA RK RYNIE OLD MAIN ROAD AND PROCEED TO SCOT NG THE SAME ROUTE TO UMZINTO. NEY:	n2 Freeway, al Ito taxi rank. D Main Road, le Ink. Iburgh Hospit	INTO MTWALUME STATION, NO 79, LEFT INTO N2 FREEWAY, LEFT ONG N2, LEFT INTO PARK RYNIE AND PROCEED TO UMZINTO FT INTO ESPERANZA MAIN ROAD TO UMZINTO, RIGHT INTO AL, RIGHT TURN INTO SCOTTBURGH TAXI RANK, DROP OFF, AND O N2 FREEWAY, LEFT INTO IFAFA BEACH, R84 DROP AND RETURN
	INTO N2 FREEW ROAD ALONG IS OR		ALUME WEST SI	DE OF MTWALUME R79 LEFT INTO PORT SHESPTONE OLD MAIN

		transport Department: Transport Province of KwaZulu-Nata		GAZETTE LGKZNG46-2023-FEB REGION: ALL
12.6	2206LS22066V10	047685 - MTWALUME TO UMZINTO		
	IFAFA BEACH NO		RIGHT TURN INTO MTWALUME STATION NO.79,LI REEWAY ALONG LEFT TURN INTO PARK RYNIE JRN INTO UMZINTO TAXI RANK.	
	-OR-			
	RIGHT INTO UM SCOTTBURGH H	ZINTO MAIN ROAD ALONG RIGHT TUR	TO OLD MAIN ROAD ALONG LEFT TURN INTO ES I INTO UMZINTO TAXI RANK OR RIGHT TURN INT RGH HOSPITAL RIGHT TURN INTO SCOTTBURGH O UMZINTO TAXI RANK.	O PARK RYNIE OLD MAIN ROAD ALONG
	BACK INTO N2 F	AD UMZINTO LEFT TURN INTO PARK	RYNIE ROAD RIGHT TURN INTO N2 FREEWAY ALC RIGHT TURN ALONG MTWALUME 79 LEFT TURN I	
	-OR-			
	RETURN FROM RANK.	JMZINTO TAXI RANK ALONG MAIN RO	AD RIGHT TURN INTO HIBBERDENE OLD MAIN RO	DAD ALONG RIGHT TURNS MTWALUME TAXI
12.7	2206LS22067A10	047684 - MTWALUME TO PORT SHEPS	TONE	
	DROP AND PICK	UP THEN TURN LEFT INTO PORT SHE LEFT TURN INTO REYNOLD STREET A	OAD PORT SHEPSTONE AND HIBBERDENE TURN PSTONE OLD MAIN ROAD ALONG RIGHT TURN IN LONG LEFT TURN INTO NELSON MANDELA AVEN	ITO BAISLY STREET RIGHT TURN INTO CONNOR
	-OR-			
			CHURCH ROAD ALONG LEFT TURN INTO NELSC ROAD INTO FACTORIES DROP AND PICK BACK I	

		Cransport Department: Transport Province of KwaZulu-Natal		GAZETTE LGKZNG46-2023-FEB REGION: ALL
1)	Application Numb	er: APP0150687	2)	Gazette Number: LGKZNG46-2023-FEB
-,	Applicant: DV HLC ID NO. 8410275202 Association: IZING		4)	Applicant Address: P O BOX 134 IZINGOLWENI
	Existing Licence H ID NO. NOT APPLI	lolder: NOT APPLICABLE CABLE	6)	4260 Existing Licence Holder Address: NOT APPLICABLE
7)	Type of application	n: NEW OPERATING LICENCE	8)	Operating Licence Number: NOTAVAILABLE
9)	Vehicle Type: MIN	IBUS	10)	1 X 15 (SEATED) + 0 (STANDING)
11)	Region: UGU-OGV	VINI		
12.1	FROM APPROVED	30684 - IZINGOLWENI TO DURBAN TAXI RANK IN IZINGOLWENI, TURN LEFT INTO N2-22, AND OAD AND RETURN ALONG THE FORWARD ROUTE IN REV		EFT INTO M4. PROCEED ALONG M4 TO DURBAN APPROVED TAXI
12.2	21008S21008S0005	0687 - IZINGOLWENI TO EDEN STORE		
	FROM IZINGOLWEN REVERSE.	NI TAXI RANK TAKE P284 TO EDEN STORE APPROVED TA)	(I RANK	OFFLOAD, LOAD AND RETURN ALONG THE FORWARD ROUTE IN
12.3			2 INTO	HARDING TAXI RANK.OFFLOAD, LOAD AND RETURN ALONG THE
12.4	21008S21008S0005	0719 - IZINGOLWENI TO MARGATE		
	FROM IZINGOLWEN ROUTE.	NI TAXI RANK TAKE P284 AND TURN LEFT TO P732 AND ST	RAIGHT	TO MARGATE TAXI RANK AND RETURN ALONG THE SAME
12.5		10732 - FROM IZINGOLWENI TAXI RANK TAKE P284, TURN L HE FORWARD ROUTE IN REVERSE.	EFT TO	P57 ROAD AND INTO BIZANA TAXI RANK. OFFLOAD, LOAD AND
12.6	21008S21008S0005	0736 - IZINGOLWENI TO ORIBI FLATS		
		NI TAXI RANK TURN TO N2-22 ORIBI FLATS AND RETURN A	LONG T	THE SAME ROUTE.
12.7		0769 - IZINGOLWENI TO THONJENI / MAHLABATHINI.		
12.8		NI TAXI RANK, TURN LEFT TO N2-22, TURN RIGHT TO D860 00773 - IZINGOLWENI TO THUNGWA TAXI RANK.	TO THO	DNJENI / MAHLABATHINI AND RETURN ALONG THE SAME ROUTE.
12.0		NI TAXI RANK TURN LEFT TO N2-22, TURN RIGHT TO D1084	1 TO TH	UNGWA TAXI RANK. OFFLOAD, LOAD AND RETURN ALONG THE
12.9	21008S2100HE1005	50765 - IZINGOLWENI TO PORT SHEPSTONE TAXI RANK.		
	FROM IZINGOLWEI THE SAME ROUTE		AIGHT T	HROUGH TO PORT SHEPSTONE TAXI RANK AND RETURN ALONG
12.10	22064C2206LS1005	0681 - IZINGOLWENI TO CHIBINI		
		TAXI RANK IN IZINGOLWENI TURN RIGHT INTO P284,INTO HE FORWARD ROUTE IN REVERSE.	N2,TUR	N LEFT INTO P58, TO CHIBINI TAXI RANK. OFF LOAD, LOAD AND
12.11	2209WC2209WC000	050609 - IZINGOLWENI TO GCILIMA BAMBULA		
	FROM APPROVED TAXI RANK IN IZINGOLWENI, INTO P284. PROCEED ALONG P284 INTO APPROVED TAXI RANK BAMBULA TAXI RANK, TURN LEFT TO P732 ROAD TO GCILIMA TAXI RANK, OFFLOAD, LOAD AND RETURN ALONG THE FORWARD ROUTE IN REVERSE.			

		ƘwaZulu-Natal		GAZETTE LGKZNG46-2023-FEB REGION: ALL
1)	Application Number: APP015068	9	2)	Gazette Number: LGKZNG46-2023-FEB
3)	Applicant: MS NKOSI ID NO. 7909035641088 Association: WAAIHOEK TAXI AS	SOCIATION	4)	Applicant Address: EKUVUKENI AREA LADYSMITH 3370
5)	Existing Licence Holder: NOT AP ID NO. NOT APPLICABLE	PLICABLE	6)	Existing Licence Holder Address: NOT APPLICABLE
7)	Type of application: NEW OPERA	TING LICENCE	8)	Operating Licence Number: NOTAVAILABLE
9)	Vehicle Type: MINIBUS		10)	1 X 15 (SEATED) + 0 (STANDING)
11)	Region: UTHUKELA			
12.1	2202DH2202DH00055740 - UITVAL T	O LADYSMITH		
	FROM UITVAL TAXI RANK, ESAMBENENI, P361 KWAHLATHINI 1&2, THOLENI, SLANFORD DOUGLAS, MAHWENI HIGH SCHOOL, EZIHLABATHINI, TURN LEFT TO HELPMEKAAR ROAD, SGWEJE SECONDARY SCHOOL, BACK TO HELPMEKAAR ROAD TURN LEFT TO SOMSHOEK VAALKOP, SPANDIKRONI, BACK TO HELPMEKAAR ROAD TO EKUVUKENI TO WAAIHOEK NOQHAZA, FITTY PARK, BACK TO HELMEKAAR ROAD, JOIN N11, STRAIGHT TO CRAWSHAW STREET, TO LYLLE STREET TURN LEFT TO PLAZA TAXI RANK (DROP OFF), BACK LYLLE STREET TO ILLING ROAD TAXI RANK AND RETURN. ALTERNATIVE: FROM UITVAL TAXI RANK, ESAMBANENI P361, DOUGLAS MAWENI HIGH SCHOOL, EZIHLABATHINI, TURN LEFT TO HELPMEKAAR ROAD SGWEJE SECONDARY SCHOOL BACK TO HELPMEKAAR ROAD, TURN LEFT TO SOMSHOEK, SPANDITHON, BACK TO HELPMEKAAR ROAD, TO			
				STEDVILLE (DROP OFF), STRAIGHT TO CRAWSHAW STREET TO STREET TO ILLINGS ROAD TACXI RANK AND RETURN.
12.2	2202DH2202DH00055744 - WAAIHOEK TO LADYSMITH FROM WAAIHOEK NOQHAZA, TO HELPMEKAAR ROAD N11, CRAWSHAW, LYLLE STREET, TURN TO PLAZA TAXI RANK (DROP OFF ONLY), BACK TO LYLLE STREET, TO ILLING ROAD TAXI RANK AND RETURN ALONG THE SAME ROUTE. ALTERNATIVE :FROM WAAIHOEK NOQHAZA, TO HELPMEKAAR, TO SHEPSTONE ROAD, TURN LEFT TO FAIRDOUGH STREET, TURN RIGHT TO HYDE STREET INTO C.F.C.C, BACK TO HYDE STREET AND FAIRDOUGH STREET , LEFT TO EGERTON STREET, RIGHT DIAMANA STREET, CONVENT STREE TURN RIGHT TO MURCHISON STREET, TURN LEFT TO ALEXANDRA STREET AND CROSS MURCHISON TO PORT ROAD, LEFT TO BATTERY STREET, T HOSPITAL BACK TO ILLING ROAD TAXI RANK AND RETURN ALONG THE SAME ROUTE. (ONLY DROP OFF).			E. AD, TURN LEFT TO FAIRDOUGH STREET, TURN RIGHT TO HYDE EGERTON STREET, RIGHT DIAMANA STREET, CONVENT STREET ROSS MURCHISON TO PORT ROAD, LEFT TO BATTERY STREET, TO
12.3	2207DB2202DH10055741 - EKUVUK	ENI TO LADYSMITH		
				, STRAIGHT TO CRAWSHAW STREET TO LYLLE STREET, TURN T TAXI RANK AND RETURN ALONG THE SAME ROUTE.
12.4	EZIHLABATHINI, TURN LEFT TO HEI VAALKOP, SPANDIKRONI, BACK TO N11, STRAIGHT TO CRAWSHAW ST ILLING ROAD TAXI RANK AND RETL ALTERNATIVE: FROM UITVAL TAXI SGWEJE SECONDARY SCHOOL BA EKUVUKENI, TO WAAIHOEK NOQH/	LPMEKAAR ROAD, SGWEJE SECOND/ HELPMEKAAR ROAD TO EKUVUKENI REET, TO LYLLE STREET TURN LEFT JRN. RANK, ESAMBANENI P361, DOUGLAS I CK TO HELPMEKAAR ROAD, TURN LEF ZA, FITTY PARK, BACK TO HELPMEKA	ARY SCHOO TO WAAIHO TO PLAZA T MAWENI HIO FT TO SOMS AR ROAD,	2, THOLENI, SLANFORD DOUGLAS, MAHWENI HIGH SCHOOL, DL, BACK TO HELPMEKAAR ROAD TURN LEFT TO SOMSHOEK DEK NOGHAZA, FITTY PARK, BACK TO HELMEKAAR ROAD, JOIN FAXI RANK (DROP OFF AND PICK UP), BACK LYLLE STREET TO GH SCHOOL, EZIHLABATHINI, TURN LEFT TO HELPMEKAAR ROAD, SHOEK, SPANDITHON, BACK TO HELPMEKAAR ROAD, TO STEDVILLE (DROP OFF AND PICK UP), STRAIGHT TO CRAWSHAW BACK TO LYLLE STREET TO ILLINGS ROAD TAXI RANK AND
12.5		NOQHAZA, FITTY PARK TO HELPMEKA		STRAIGHT TO CRAWSHAW STREET TOLYLLE STREET, TURN LEFT ET TO ILLING STREET TAXI RANK AND RETURN ALONG THE SAME

		transport Department: Transport Province of KwaZulu-Natal		GAZETTE LGKZNG46-2023-FEB REGION: ALL
	Application Num	ADD0150601		Gazette Number: LGKZNG46-2023-FEB
1) 3)	Applicant: PB N ID NO. 69041559		2) 4)	Applicant Address: WARD 19 DUDUDU SCOTTSBURGH 4180
5)	Existing Licence ID NO. NOT APP	9 Holder: NOT APPLICABLE PLICABLE	6)	Existing Licence Holder Address: NOT APPLICABLE
7)	Type of applicat	ion: NEW OPERATING LICENCE	8)	Operating Licence Number: NOTAVAILABLE
9)	Vehicle Type: M		10)	1 X 15 (SEATED) + 0 (STANDING)
11)	Region: UGU-O	GWINI		
12.1	2209WC21004R0	0053648 - UMZINTO TO DURBAN		
	DEPART FROM UMZINTO TAXI RANK, TURN LEFT INTO UMZINTO OLD MAIN ROAD, TURN LEFT INTO PARK RYNIE – UMZ R6129 (PARK RYNIE IXOPO ROAD), TURN LEFT INTO R104, THEN INTO N2 FREEWAY NORTH BOUND, TURN LEFT INTO J INTO JEFFELS ROAD, DROP OFF POINT AT THE INTERSECTION OF PROSPECTION ROAD, TURN RIGHT INTO OLD SOUT INTO PRINCE MCWAYIZENI DRICE, DROP OFF POINT EZIMBUZINI TAXI RANK, PROCEED ALONG PRINCE MCWAYIZENI D MANGOSUTHU HIGHWAY, DROP OFF POINT AT THE UMLAZI TEHUIS HOTEL ENTRANCE, PROCEED ALONG SOUTH COA S.J.SMITH HOSTEL ENTRANCE, PROCEED ALONG THE SOUTH COAST, DROP OFF POINT AT MEREBANK RAILWAY STAT COAST ROAD, THEN TURN LEFT INTO EDWIN SWALES VC DRIVE, PROCEED TO UMBILO ROAD DROP OFF POINT AT KIN PROCEED ALONG UMBILO ROAD THEN TURN RIGHT INTO GALE STREET, TURN LEFT INTO WARWICK AVENUE, TURN R 293 AND OFFLOAD PASSENGERS.		NORTH BOUND, TURN LEFT INTO JOYNER ROAD, TURN RIGHT ROAD, TURN RIGHT INTO OLD SOUTH COAST ROAD, TURN LEFT EED ALONG PRINCE MCWAYIZENI DRIVE, TURN RIGHT INTO NCE, PROCEED ALONG SOUTH COAST ROAD, DROP OFF POINT AT OINT AT MEREBANK RAILWAY STATION, PROCEED ALONG SOUTH BILO ROAD DROP OFF POINT AT KING EDWARD ENTRANCE,	
	(RETURN JOURI	NEY)		
	INTERSECTION LEFT INTO THE RIGHT INTO R61	WITH SMITH STREET, TURN RIGHT INTO SOUTHERN FREEV R100, TURN RIGHT INTO R120, DROP OFF POINT AT THE GJ	NAY (M4) I CROOK E, TURN	ITO WEST STREET, TURN RIGHT INTO PARK STREET AT THE), LEFT INTO THE N2 SOUTH BOUND, PROCEED STRAIGHT, TURN ES HOSPITAL ENTRANCE, PROCEED ALONG THE R102, TURN RIGHT INTO PARK RYNIE UMZINTO ROAD, TURN RIGHT INTO THE PASSENGERS.
12.2	2209WC22067A1	0053656 - 9. UMZINTO TO PORT SHEPSTONE		
	BOUNDARY, TUP MISSION UMZUM INTERSECTION	/IBE ROAD, DROP OFF ONLY AT THE INTERSECTION OF R1(AND R102, DROP OFF ONLY AT SOUTH PORT, TURN OFF AL	NG R102 02 AND U LONG R1	, DROP OFF ONLY, AT THE INTERSECTION OF R102 PAIRVIEW
	RETURN JOURN	EY.		
	INTO COLLEY S LEFT INTO ESPE SHABALALA, DR	TREET, TURN LEFT INTO BAZLEY STREET, LEFT AGAIN INTO RANZA SEZELA RAOD, DROP OF AT BURTON INTERSECTIO) R102, 1)n of es Rn Righ	TONE STREET, TURN RIGHT INTO REYNOLD STREET, TURN RIGHT 'URN RIGHT AGAIN IN N2 FREEWAY NORTH BOUNDARY, TURN SPERANZA SEZELA AND R102, DROP OFF AT KWA NYUSWA AT T INTO UMZINTO OLD MAIN ROAD, TURN RIGHT INTO UMZINTO ERS.
12.3	2209WC2206LS0 (FORWARD JOU	0053655 - UMZINTO TO PORT ST. JOHNS RNEY)		
		JMZINTO TAXI RANK, TURN LEFT UMZINTO OLD MAIN ROAD H BOUND, UNTIL END OF FREEWAY, PROCEED ALONG R61		LEFT INTO ESPERANZA SEZELA ROAD, TURN RIGHT INTO N2 T TO PORT ST. JOHNS MUNICIPALITY TAXI RANK.
	(RETURN JOURI	NEY)		
	SOUTH BROOM, OFF LOAD AT BU LOAD PASSENG PULANGWENI, C	PROCEED ALONG THE N2 FREEWAY, TURN LEFT AT THE S JRTON POINT AND OFF LOAD PASSENGERS AT NYUSWA T ERS AT NDLOVINI, OFF LOAD PASSENGERS AT MAHLUBI S	SEZELA I URN OFF TORE, O RS AT ES	AIGHT UNTIL THE BEGINNING OF N2 FREEWAY NORTH BOUND, AT NTERCHANGE, TURN LEFT AGAIN INTO ESPERANZA SEZELA ROAD, 5, OFF LOAD AT SHABALALA POINT, OFF LOAD AT GILIBHENI, OFF FF LOAD PASSENGERS, BENEVA OFF LOAD PASSENGERS AT SPERANZA, OFF LOAD AT ENGEN GARAGE, OFF LOAD AT FNB AND ZINTO TAXI RANK, OFF LOAD PASSENGERS.
12.4	2209WC2206LS0	0053657 - UMZINTO TO SCOTTBURGH & RETURN.		
	UP AT UMZINTO LEFT INTO R612 PROCEED PICK ALONG R612, PI LANE, PICK UP A PICK UP AT RAII INTO MAIN STRE INTO R102 DROI	SECONDARY SCHOOL POINT, TURN LEFT INTO COURT RO DROP OFF AND PICK UP AT UMZINTO PRISON, PROCEED P UP AND DROP OFF AT KWA SMITH TURN OFF, PROCEED P CK UP AND DROP OFF AT PENNY ROAD (PARK HILL GARAG NND DROP OFF AT HOME AFFAIRS TURN OFF, DROP OFF AI WAY STATION, DROP OFF AND PICK UP AT CONVENT ROA ET, BEACH ROAD, DROP OFF AND PICK AT THE PILLAY MA	AD DRO ALONG R ICK UP A SE) PROC ND PICK AD TURN RKET, P R102 DF	URN LEFT INTO UMZINTO PARK RYNIE ROAD, DROP OFF AND PICK P OFF AND PICK UP AT OK FOOD MARKET PROCEED AND TURN 612 PICK UP AND DROP OFF AT KWAMELHLOENTOMBI POINT, ND DROP OFF AT ELLINGHAM ESTATES TURN OFF, PROCEED EED ALONG THE SAME ROAD PICK UP AND DROP OFF AT KARIMS UP AT CAFÉ ERICA AND TOTAL GARAGE POINT, DROP OFF AND OFF, PROCEED ALONG FIRST STREET PARK RYNIE TURN LEFT ROCEED ALONG MAIN STREET AT THE INTERSECTION TURN RIGHT ROP OFF AT SCOTTBURGH MALLTURN OFF, DROP OFF AND PICK I TAXI RANK.

		transport		~ A 7FTTF
2		transport Department:		GAZETTE
		Transport		LGKZNG46-2023-FEB
	Statistical Statis	Province of KwaZulu-Natal		REGION: ALL
12.5		00053659 - UMZINTO TO IFAFA BEACH		
	TO R102. DROP PROCEED ALO ROAD (BAZLEY	OFF OR PICK UP BURTON INTERSECTION NG R102 DROP OFF OR PICK UP KWA MAH ROAD) DROP OFF OR PICK UP AT INTERS	ILOKOHLOKO COMPOUND, PICK UP OR DROP	P KWA MAGWAZA JIJI INTERSECTION AND R102 P OFF AT INTERSECTION OF R102 AND P560 IT INTO LAGOON DRIVE DROP OFF OR PICK UP
	P560 DROP OFF FARM ENTRANC UP KWA BURTC NDLOVINI, DRO OFF AND PICK U DROP OFF AT U MAIN ROAD PIC PICK UP AT KIS CHECKOUT PRO	: OR PICK UP AT THE INTERSECTION OF F CE. RETURN ALONG R102 DROP OFF AND IN INTERSECTION TURN LEFT TO ESPERA P OFF PICK UP KWA JIJI JUNCTION, DROP JP ECHIBINI, DROP OFF AND PICK UP AT IMZINTO MOTOR GARAGE AND PICK UP TI K UP AND DROP OFF UMZINTO TOWN BO.	PICK UP AT KWA MAHLOKOHLOKO COMPOUN NZA SEZELA ROAD DROP OFF AND PICK UP K OFF AND PICK UP KWAHLANTI, DROP OFF AN SPERANZA DRIFT STORE TURN OFF DROP O JRN RIGHT TO UMZINTO OLD MAIN ROAD AT I ARD PROCEED ALONG MAIN ROAD, DROP OFF AT ADAMS DROP OFF, OR PICK UP AT CU	R102 DROP OFF OR PICK UP AT THE BANANA ID PROCEED ALONG R102, DROP OFF OR PICK WAN YUSWA, DROP OFF AND PICK UP AT ID PICK UP AT BENEVA INTERSECTION, DROP FF AND PICK UP UMZINTO RAILWAY STATION, FNB DROP OFF AND PICK UP PROCEED ALONG AT QUICK FITT OR PICK UP DROP OFF OR
12.6	2209WC2209WC	00053649 - UMZINTO TO GHANDINAGER		
	AND PICK UP AT INTO OLD MAIN HAZELWOOD S PICK UP AT THE RIGHT INTO FAI NIGHTINGALE A INTERSECTION DROP OFF AND	I THE PARKING AREA ALONG THE UNNAM ROAD P197/1, DROP OFF AND PICK UP AT TORE PROCEED ALONG OLD MAIN ROAD, E INTERSECTION OF NIGHTINGALE ROAD, CON ROAD DROP OFF AND PICK UP AT IN IND FALCON ROAD, TURN LEFT INTO NIGH OF FLAMINGO AND P197/1 (UMZINTO OLD	ED ROAD AT RIVÉRSIDÉ PARK. TURN RIGHT I 'TEMPLE ROAD TURN OFF ALONG THE SAME TURN RIGHT INTO FLAMINGO ROAD LEADING DROP OFF AND PICK UP AT INTERSECTION O ITERSECTION OF FALCON ROAD, DROP OFF / ITINGALE ROAD, TURN RIGHT INTO FLAMING MAIN ROAD, TURN LEFT INTO P197/1 DROP OM MAIN ROAD P197/1 DROP OFF AND PICK UF	OLD MAIN ROAD, DROP OFF AND PICK UP AT TO GHANDINAGER TOWNSHIP, DROP OFF AND F NIGHTINGALE AND PELICAN ROAD, TURN NND PICK UP AT THE INTERSECTION OF D ROAD. DROP OFF AND PICK AT THE
12.7	2209WC2209WC (FORWARD JOL	:00053651 - 4. UMZINTO TO MALANGENI A IRNEY)	REA	
	FIRST NATIONA THE SAME ROA PICK UP PASSE PROCEED ALON INTERSECTION. INTERSECTION. PICK UP PASSE DROP OFF AT N OFF AND PICK I ALONG D13 ROO MHANGAMKHUI UNNAMED ROA ROAD. DROP OI MHANGAMKHUI UNNAMED ROA ROAD. DROP OI AND PICK UP AT INTO ESPERAN. ROAD INTERSE THE SAME ROA PICK UP AT UM. BANK. DROP OF PROCEED ALON	L BANKS, TURN LEFT INTO ESPERANZA S D, DROP AND PICK UP PASSENGERS AT E NGERS AT DRIFT STORE, PROCEED ALON IG THE SAME ROAD, DROP AND PICK UP DROP AND PICK UP PASSENGERS AT AM DROP AND PICK UP PASSENGERS AT AM DROP AND PICK UP PASSENGERS AT AM USERS AT SHABALALA POINT, PROCEED IS 25ZELA OFF-RAMP, PROCEED ALONG F JP AT THE D13 ROAD INTERSECTION, TUF AD, DROP OFF AND PICK UP AT NKOMBO D. DROP OFF AND PICK UP AT KWAMISGIMA LURN F AND PICK UP AT KWAMISGIMALA, TURN F AND PICK UP AT KWAMSITHELA, TURI F KAND PICK UP AT KWAMSITHELA, TURI F KAND PICK UP AT KWAMSITHELA, TURI F KAND PICK UP AT KWAMSITHELA, TURI CITON (PLANGWENI), DROP OFF AND PICK D, DROP OFF AND PICK UP AT ESPERANZ ZINTO STATION, TURN RIGHT INTO UMZIN F AND PICK UP AT KISMET TRADING STO IG THE SAME ROAD THEN TURN RIGHT IN	EZELA ROAD, DROP AND PICK UP PASSENGE (SPERANZA OLD MILL, DROP AND (G THE SAME ROAD, DROP AND PICK UP PAS: PASSENGERS AT EZIMANGWENI, DROP OFF AND IAHLUBI STORE (KWAHLANTI), DROP OFF AND LOVINI, DROP OFF AND PICK UP PASSENGERS ALONG THE SAME ROAD, DROP AND PICK UP 102, DROP OFF AND PICK UP PASSENGERS A IN LEFT INTO D13, DROP OFF AND PICK UP AT NTERSECTION THEN TURN RIGHT INTO AN UI IGHT INTO D13 ROAD. PROCEED ALONG THE UNTIL THE INTERSECTION WITH ESPERANZA DROP OFF AND PICK UP AT MNGQUBUZENI	SENGERS AT D13 INTERSECTION (PLANGWENI), IND PICK UP PASSENGERS AT BENEVA PICK UP PASSENGERS AT KWAJIJI SAT GLIBENI INTERSECTION, DROP OFF AND AT N2 ON RAMP, PROCEED INTO R102 ROAD, IT OLD SEZELA ROAD INTERSECTION, DROP KWASHANGE LOADING ZONE, PROCEED NNAMED ROAD, PROCEED ALONG THE SAME SAME ROAD, PROCEED ALONG THE SAME SAME ROAD, PROCEED ALONG THE SAME SAME ROAD, PROCEED ALONG THE SAME AND PICK UP AT MAGUNDENYANA, DROP OFF SEZELA ROAD INTERSECTION, TURN LEFT AT PLANGWENI AND ESPERANZA SEZELA DRIFT STORE TURN OFF. PROCEED ALONG AT SOMKHANDI HOSPITAL. DROP OFF AND AT SOMKHANDI HOSPITAL. DROP OFF AND AT STANDARD BANK AND FIRST NATIONAL DROP OFF AD PICK UP AT CHECKOUT.
12.8	DEPART FROM D13 ROAD, PRO ENTRANCE, PRI KELSO CLINIC S SAME ROAD AT RIGHT INTO R1(HOLIDAY RESO	ICEED, TURN LEFT INTO R102, DROP OFF OCEED AT TEA GARDEN, DROP OFF AND I SHELTER, PROCEED AND TURN RIGHT INT HAPPY WANDERERS CARAVAN PARK CIR J2, DROP OFF AND PICK UP AT ABRAMS F.	AND PICK UP AT SELBOURNE HOTEL GOLF CI PICK UP AT AIRES NURSERY TURN OFF, PROC O KELSO STATION ROAD, DROP OFF AND PIC CLE, DROP OFF AND PICK UP PASSENGERS, ARM, TURN OFF, PROCEED ALONG R102, DRC	CEED ALONG R102, DROP OFF AND PICK UP AT ICK UP AT THE STATION, PROCEED ALONG THE TURN BACK ALONG STATION ROAD, TURN
	INTO R102, DRC STATION ROAD PASSENGERS A NKOMBO POINT ROAD UMZINTO	PARK RYNIE STATION, TURN LEFT INTO R P OFF AND PICK UP PASSENGERS AT AB , TURN OFF PROCEED ALONG R102, DROF , TPENNINGTON TEA GARDENS, TURN OF , PROCEED ALONG D13 ROAD, AT INTERS , AND TURN RIGHT INTO UMZINTO TAXI R	RAMS FARMS, PROCEED ALONG R102, DROP OFF AND PICK UP PASSENGERS AT THE CLI F, PROCEED, TURN RIGHT INTO D13 ROAD, D SECTION, TURN RIGHT INTO SEZELA ESPERAN	NIC SHELTER, DROP OFF AND PICK UP
12.9	2209WC2209WC (FORWARD JOL	:00053653 - UMZINTO TO SHAYAMOYA JRNEY)		
		THE UMZINTO TAXI RANK, TURN LEFT AT O ROAD, OFF LOAD AT THE TOWNSHIP AN	THE UMZINTO MAIN ROAD, TURN LEFT INTO T ID RETURN.	OWN BOARD, PROCEED TO SHAYAMOYA
	(RETURN JOUR	NEY)		
		FIT, OFF LOAD AT KISMET, OFF LOAD AT A	SENGERS, TURN LEFT TO TOWN BOARD, OFF DAMS STORE, PROCEED TO UMZINTO AND O	

		transport Department: Transport Province of KwaZulu-Natal	GAZETTE LGKZNG46-2023-FEB REGION: ALL
12.10	2209WC2209WC	00053654 - UMZINTO TO LUSIKISIKI.	
	FORWARD JOU	RNEY.	
			OLD MAIN ROAD, TURN LEFT INTO ESPERANZA SEZELA ROAD, TURN RIGHT INTO ND PROCEED ALONG R61 DIRECT TO LUSIKISIKI MUNICIPALITY TAXI RANK.
	RETURN JOURN	IEY.	
	AT SOUTH BRO OFF LOAD PASS	OM, PROCEED ALONG THE N2 FREEWAY, TURN LE SENGERS AT EPULANGWENI, OFF LOAD PASSENGI E, OFF LOAD KISMET STORE AND OFF LOAD AT CH	WAY, PROCEED STRAIGHT UNTIL THE BEGINNING OF N2 FREEWAY NORTH BOUND FT AT SEZELA INTER CHANGE, TURN LEFT AGAIN INTO ESPERANZA SEZELA ROAD, ERS AT CHIBINI AND OFF LOAD PASSENGERS AT ESPERANZA, OFF LOAD AT IECKOUT STORE UMZINTO, PASS ROBOTS, TURN RIGHT, OFF LOAD PASSENGERS
12.11	2209WC2209WC	00053658 - UMZINTO TO DUMISA.	
	FORWARD JOU	RNEY.	
	PARKING AREA TEMPLE ROAD, PROCEED ALON PROCEED ALON DROP OFF AND ON THE SAME F	, PROCEED TO THE UMZINTO OLD MAIN ROAD AND DROP OFF AND PICK UP PASSENGERS AT HAZELV IG THE D153 ROAD, THEN DROP OFF AND PICK UP IG THE D153 ROAD THEN DROP OFF AND PICK UP PICK UP PASSENGERS AT KWA MAKHANYA, PROC	N, TURN LEFT INTO RIVERSIDE PARK, DROP OFF AND PICK UP PASSENGERS AT THE TURN LEFT, ALONG THE MAIN ROAD, DROP OFF AND PICK UP PASSENGERS AT VOOD STORE, PROCEED ALONG THE OLD MAIN ROAD, TURN LEFT INTO D153 ROAD, AT KARIMS, PROCEED ALONG D153 ROAD, DROP OFF AND PICK UP AT OQALWENI, PASSENGERS AT GODENI, DROP OFF AND PICK UP PASSENGERS AT MALUNGISA, EED ALONG THE SAME D153, DROP OFF AND PICK UP AT KWA NGCOBO, PROCEED TORE, DROP OFF AND PICK UP PASSENGERS AT KWAMVUBU ESIQIWINI, PROCEED VADUMISA ERINGINI.
	FORWARD JOU	RNEY.	
	PROCEED ALON PASSENGERS A ALONG THE SAI KWAMALUNGIS. ROAD (D153), TI SAME ROAD, PI	IG THE SAME ROAD, PICK UP AND DROP OFF PASS T KWANGCOBO STORE, PROCEED ALONG THE SA ME ROAD, PICK UP AND DROP OFF PASSENGERS A A, PROCEED PICK UP AND DROP OFF AT OOALWEF JRN RIGHT INTO UMZINTO OLD MAIN ROAD, PICK L CK UP AND DROP OFF PASSENGERS AT TEMPLE R	PROCEED ALONG D153 ROAD, PICK UP AND DROP AT KWAMBULU ESIQIWINI, SENGERS AT KWANTOBELA STORE PROCEED, PICK UP AND DROP OFF ME ROAD, PICK UP AND DROP OFF PASSENGERS AT EDIPHWINI RANK, PROCEED IT KWAMAKANYA, PROCEED PICK UP AND DROP OFF PASSENGERS AT II, PROCEED AND PICK PASSENGERS AT KARIMS, PROCEED ALONG THE SAME IP AND DROP OFF PASSENGERS AT HAZELWOOD STORE, PROCEED ALONG THE OAD, PROCEED ALONG THE OLD MAIN ROAD, TURN RIGHT INTO RIVERSIDE PARK IRN INTO UMZINTO OLD MAIN ROAD, TURN LEFT INTO UMZINTO TAXI RANK.
12.12	2209WC31001F1	0053650 - UMZINTO TO BHIZANA AND RETURN:	
		UMZINTO TAXI RANK, TURN LEFT AT UMZINTO OLD THBOUND UNTIL THE END OF THE FREEWAY PROC	MAIN ROAD, TURN LEFT ESPERANZA SEZELA ROAD AND TURN RIGHT INTO EED ALONG R61 DIRECT TO BHIZANA TAXI RANK.
	DEPART FROM BOUND AT SOU SEZELA ROAD, AND OFF LOAD LOAD AT ENGIN	THBROOM PROCEED ALONG THE N2 FREEWAY, TU OFF LOAD AT BURTON AND OFF LOAD AT NYUSWA AT MAHLUBI STORE, OFF LOAD AT BHINIVA, OFF L	REEWAY PROCEED STRAIGHT UNTIL BEGINNING OF THE N2 FREEWAY NORTH JRN LEFT AT THE SEZELA INTERSECTION, TURN LEFT AGAIN INTO ESPERANZA A, OFF LAOD AT KWA SHABALALA, OFF LOAD AT GILBHEN , OFF LOAD AT NDLOVIN DAD AT EPULANGWEN, OFF LOAD AT CHIBINI, OFF LOAD AT ESPERANZA , OFF LOAD AT KISMET STORE AND OFF LOAD AT CHECKOUT STORE , PASS ROBOT

		transport Department: Transport Province of KwaZulu-Natal		GAZETTE LGKZNG46-2023-FEB REGION: ALL
1)	Application Nur	nber: APP0150696	2)	Gazette Number: LGKZNG46-2023-FEB
3)	Applicant: FE N ID NO. 72050652 Association: NF		4)	Applicant Address: B10 MAPHANGA ROAD GREYTOWN 3250
5)	Existing Licence ID NO. NOT APP	e Holder: NOT APPLICABLE PLICABLE	6)	Existing Licence Holder Address: NOT APPLICABLE
7)	Type of applicat	tion: NEW OPERATING LICENCE	8)	Operating Licence Number: NOTAVAILABLE
9) 11)	Vehicle Type: M Region: UMGUN		10)	1 X 15 (SEATED) + 0 (STANDING)
12.1	FROM APPROVE ZAG ROAD, INTO INTO ZONDI RO. ROAD, INTO LOI CATHCART STR CULLUM STREE	D GWANA ROAD, INTO NGWENYA ROAD, INTO SOK AD, INTO INDUNA AVENUE, INTO FRANCE ROAD, J JIS BOTHA AVENUE, INTO BROWNING STREET, INT EET, INTO YORK STREET, COOPER STREET, INTO	HABASE ROAD, N ITO ANGOLA ROA O PINE STREET, SARGEANT STRE NTO SLATTER ST	TO MAPHANGA ROAD, INTO KOMBA ROAD, INTO JABULA, INTO ZIG- ITHEMBU ROAD, INTO COCHRAINE ROAD, INTO MAKHWACA ROAD, D, INTO HOSPITAL ROAD, INTO DR.GORDIN, INTO DR.ELLIOT INTO DURBANSTREET, INTO VORTREKKER STREET, INTO SET, INTO SHEPSTONE STREET, INTO ERSKINE STREET, INTO MC REET, INTO SHEPSTONE STREET, INTO BELL STREET, INTO GREYTOWN REEVERSE.
12.2	KZPRERC27722 FROM APPROVE ROAD STRAIGH AGAIN WITH OL WRIGHT INTO V USING THE SAM	85 - NHLALAKAHLE TO GREYTOWN HUMAN SETTLE ED TAXI RANK PASS BUHLEBUYEZA SECONDARY S T UP TO GREYTOWN SLUMS CLEARANCE HUMAN 3 D CEMETRY ROAD, TURN RIGHT INTO BELL STREE OORTREKKER STREET, PINE STREET, YORK STRE	EMENTS (SLUMS) SCHOOL AND INT SETTLEMENTS R T PASS SEAURGI ET, CATHCART S	

		transport Department: Transport Province of KwaZulu-Natal		GAZETTE LGKZNG46-2023-FEB REGION: ALL
1)	Application Nur	nber: APP0150699	2)	Gazette Number: LGKZNG46-2023-FEB
3)	Applicant: FE N ID NO. 7205065: Association: NF		4)	Applicant Address: B10 MAPHANGA ROAD GREYTOWN 3250
5)	Existing Licenc ID NO. NOT APF	e Holder: NOT APPLICABLE PLICABLE	6)	Existing Licence Holder Address: NOT APPLICABLE
7)	Type of applica	tion: NEW OPERATING LICENCE	8)	Operating Licence Number: NOTAVAILABLE
9)	Vehicle Type: N		10)	1 X 14 (SEATED) + 0 (STANDING)
11)	Region: UMGUN	IGUNDLOVU		
12.1	FROM APPROVI ZAG ROAD, INTI INTO ZONDI RO ROAD, INTO LO CATHCART STR CULLUM STREE	D GWANA ROÁD, INTO NGWENYA ROAD, INTO SO AD, INTO INDUNA AVENUE, INTO FRANCE ROAD, I JIS BOTHA AVENUE, INTO BROWNING STREET, IN EET, INTO YORK STREET, COOPER STREET, INTO	KHABASE ROAD, M INTO ANGOLA ROA ITO PINE STREET, O SARGEANT STRE INTO SLATTER ST	TO MAPHANGA ROAD, INTO KOMBA ROAD, INTO JABULA, INTO ZIG- TTHEMBU ROAD, INTO COCHRAINE ROAD, INTO MAKHWACA ROAD, D, INTO HOSPITAL ROAD, INTO DR.GORDIN, INTO DR.ELLIOT INTO DURBANSTREET, INTO VOORTREKKER STREET, INTO ET, INTO SHEPSTONE STREET, INTO ERSKINE STREET, INTO MC REET, INTO KELLY STREET, INTO BELL STREET, INTO GREYTOWN REVERSE.
12.2	FROM APPROVI ROAD STRAIGH AGAIN WITH OL WRIGHT INTO V USING THE SAM	T UP TO GREYTOWN SLUMS CLEARANCE HUMAN D CEMETRY ROAD, TURN RIGHT INTO BELL STRE OORTREKKER STREET, PINE STREET, YORK STR	SCHOOL AND INTO SETTLEMENTS RO ET PASS SEAURGI EET, CATHCART S	CLEARANCE ERF 1203) D MAPHANGA ROAD OR KOMBA TURN RIGHT TO OLD CEMETRY DVING AROUND THE PLACE PICK AND DROP AND RETURN BACK ENT STREET PICK AND DROP @DURBAN STREET, TURN LEFT OR TREET, COOPER STREET PICK AND DROP AND RETURN BACK AXI RANK OFFLOAD AND LOAD AND RETURN BACK ALONG

		transport Department: Transport Province of KwaZulu-Natal		GAZETTE LGKZNG46-2023-FEB REGION: ALL
1)	Application Num	nber: APP0150701	2)	Gazette Number: LGKZNG46-2023-FEB
3)	Applicant: K MB. ID NO. 60051353 Association: TU		4)	Applicant Address: P.O BOX 531 TUGELA FERRY
				3010
5)	Existing Licence ID NO. NOT APP	• Holder: NOT APPLICABLE LICABLE	6)	Existing Licence Holder Address: NOT APPLICABLE
7)	Type of applicat	ion: NEW OPERATING LICENCE	8)	Operating Licence Number: NOTAVAILABLE
9)	Vehicle Type: M	INIBUS	10)	1 X 15 (SEATED) + 0 (STANDING)
11)	Region: UMZINY	ΆΤΗΙ		
12.1				/ R33, TURN RIGHT INTO P1272 PASS SIVIVANENI PICK AND DROP, NI DROP OFF AND PICK UP AND RETURN USING THE SAME ROUTE
12.2				IOSPITAL, PASS NGIDI PICK UP AND DROP OFF PASS CWAKA THEN /ENI AND RETURN WITH THE PASSENGERS USING THE SAME
12.3	RIGHT INTO D12 RETURN ALONG	4 - FROM TUGELA FERRY TAXI RANK, TURN RIGHT 73, CARRY ON WITH THAT ROAD VIA NOCOMBOSH THE SAME ROUTE. ROP PASSENGERS TO AND FROM	INTO R33, PASS E CLINIC AND CA	THE HOSPITAL, CARRY ON WITH R33 TILL CWAKA AND TURN RRY ON DOWN WITH D1273 TO MBUSWEI PRIMARY SCHOOL AND
12.4	OPHATHE AREA	THEN TURN LEFT INT R74 PASS MHLUMBA, PASS I	BUSANI, PASS KV	-KOPI TURN RIGHT INTO P368 PASS MBANGWENI AREA, PASS VA-NHLIWE TURN INTO REIEF STRAIGHT TO WEENEN THEN TURN TAXI RANK AND RETURN ALONG THE SAME ROUTE.
12.5		99 - FROM TUGELA FERRY TAXI TURN LEFT INTO R IINE,FABENI STADIUM, EZILIMENI,KEATE'S DRIFT,E		OP OFF PASSENGERS ONLY.CARRY ON WITH R33 DROP-OFF AT MPANZA AND RETURN ALONG THE SAME ROUTE.
12.6	MHLANGANE, PA			JRN RIGHT INTO P280 PASS MSHAYEZAFE, PASS MBABANE,PASS JRN LEFT INTO VALLEY STREET AND TURN RIGHT INTO TAXI RANK
	WE PICK AND DE	ROP PASSENGERS TO AND FROM.		

		transport Department: Transport Province of KwaZulu-Natal		GAZETTE LGKZNG46-2023-FEB REGION: ALL
1)	Application Nun	nber: APP0150703	2)	Gazette Number: LGKZNG46-2023-FEB
3)	Applicant: K MB ID NO. 60051353 Association: TU		4)	Applicant Address: P.O BOX 531 TUGELA FERRY
5)	Existing Licence ID NO. NOT APP	e Holder: NOT APPLICABLE LICABLE	6)	3010 Existing Licence Holder Address: NOT APPLICABLE
7)	Type of applicat	ion: NEW OPERATING LICENCE	8)	Operating Licence Number: NOTAVAILABLE
ý 9)	Vehicle Type: M	INIBUS	10)	1 X 15 (SEATED) + 0 (STANDING)
11)	Region: UMZINY	/ATHI		
12.1	STATION, CARR		S, TURN L	/ R33 PASS CWAKA, PASS POMEROY, PASS HELPMEKAAR POLICE EFT INTO WILSON STREET, TURN WITH VICTORIA STREET, THEN ITH PASSENGERS USING THE SAME ROUTE.
12.2				/ R33, TURN RIGHT INTO P1272 PASS SIVIVANENI PICK AND DROP, NI DROP OFF AND PICK UP AND RETURN USING THE SAME ROUTE
12.3				OSPITAL, PASS NGIDI PICK UP AND DROP OFF PASS CWAKA THEN /ENI AND RETURN WITH THE PASSENGERS USING THE SAME
12.4	FROM APPROVE	0052777 - TUGELA FERRY TO PIETERMARITZBURG ED TAXI RANK IN TUGELA FERRY INTO R33 PASS GREYTO BURG TAXI RANK, RETURN ALONG FORWARD ROUTE IN R		NEW HANOVER INTO OLD GREYTOWN ROAD INTO
12.5	FROM APPROVE			ASTLE PASS VOLKSRUST, STANDERTON PASS BALFOUR INTO AND RETURN ALONG THE FORWARD ROUTE IN RESERVE.
12.6		0052780 - TUGELA FERRY TO GREYTOWN ED TAXI RANK IN TUGELA FERRY INTO R33 ROADS, PASS I	KEATES D	RIFT - INTO GREYTOWN TAXI RANK RETURN ALONG THE SAME
12.7		0052781 - TUGELA FERRY TO POMEROY ED TAXI RANK IN TUGELA FERRY INTO R33 AND PROCEED		ROY TAXI RANK, RETURN ALONG THE SAME ROUTE.
12.8	FROM APPROVE			NEW HANOVER INTO OLD GREYTOWN ROAD INTO N3 DROP OFF IND LOAD PASSENGERS, RETURN ALONG THE FORWARD ROUTE
12.9	OPHATHE AREA		I, PASS KV	-KOPI TURN RIGHT INTO P368 PASS MBANGWENI AREA, PASS VA-NHLIWE TURN INTO REIEF STRAIGHT TO WEENEN THEN TURN TAXI RANK AND RETURN ALONG THE SAME ROUTE.

		transport Department: Transport Province of KwaZulu-Natal		GAZETTE LGKZNG46-2023-FEB REGION: ALL
1)	Application Nun	nber: APP0150704	2)	Gazette Number: LGKZNG46-2023-FEB
3)	Applicant: K MB ID NO. 60051353 Association: TU		4)	Applicant Address: P.O BOX 531 TUGELA FERRY
5)	Existing Licence ID NO. NOT APF	e Holder: NOT APPLICABLE LICABLE	6)	3010 Existing Licence Holder Address: NOT APPLICABLE
7)	Type of applicat	ion: NEW OPERATING LICENCE	8)	Operating Licence Number: NOTAVAILABLE
9)	Vehicle Type: M	INIBUS	10)	1 X 15 (SEATED) + 0 (STANDING)
11)	Region: UMZINY	/ATHI		
12.1				V R33, TURN RIGHT INTO P1272 PASS SIVIVANENI PICK AND DROP, NI DROP OFF AND PICK UP AND RETURN USING THE SAME ROUTE
12.2				IOSPITAL, PASS NGIDI PICK UP AND DROP OFF PASS CWAKA THEN /ENI AND RETURN WITH THE PASSENGERS USING THE SAME
12.3	FROM APPROVE	052777 - TUGELA FERRY TO PIETERMARITZBURG ED TAXI RANK IN TUGELA FERRY INTO R33 PASS GRE BURG TAXI RANK, RETURN ALONG FORWARD ROUTE		NEW HANOVER INTO OLD GREYTOWN ROAD INTO
12.4	FROM APPROVE			ASTLE PASS VOLKSRUST, STANDERTON PASS BALFOUR INTO AND RETURN ALONG THE FORWARD ROUTE IN RESERVE.
12.5		0052780 - TUGELA FERRY TO GREYTOWN ED TAXI RANK IN TUGELA FERRY INTO R33 ROADS, P	ASS KEATES D	RIFT - INTO GREYTOWN TAXI RANK RETURN ALONG THE SAME
12.6		0052781 - TUGELA FERRY TO POMEROY ED TAXI RANK IN TUGELA FERRY INTO R33 AND PRO(CEED TO POME	ROY TAXI RANK, RETURN ALONG THE SAME ROUTE.
12.7	FROM APPROVE			NEW HANOVER INTO OLD GREYTOWN ROAD INTO N3 DROP OFF AND LOAD PASSENGERS, RETURN ALONG THE FORWARD ROUTE
12.8	OPHATHE AREA		JSANI, PASS KV	-KOPI TURN RIGHT INTO P368 PASS MBANGWENI AREA, PASS VA-NHLIWE TURN INTO REIEF STRAIGHT TO WEENEN THEN TURN TAXI RANK AND RETURN ALONG THE SAME ROUTE.
12.9		50 - FROM TUGELA FERRY TAXI TURN RIGHT INTO R3 STREET R68, TURN LEFT INTO SMITH STREET PROC		MEROY, PASS POMEROY VIA R33 TO HELPMEKAAR, CARRY ON EE TAXI RANK.
	OFFLOAD AND L	OAD AND RETURN ALONG THE SAME ROUTE.		

		transport		GAZETTE
- 2		Transport		LGKZNG46-2023-FEB
	State State	Province of KwaZulu-Natal		REGION: ALL
1)	Application Nur	nber: APP0150709	2)	Gazette Number: LGKZNG46-2023-FEB
3)	Applicant: AW 0 ID NO. 6609085 Association: W		4)	Applicant Address: 2B HAZEL ROAD WOODLANDS, PMBURG
5)	Existing Licenc ID NO. NOT APP	e Holder: NOT APPLICABLE PLICABLE	6)	3201 Existing Licence Holder Address: NOT APPLICABLE
7)	Type of applica	tion: NEW OPERATING LICENCE	8)	Operating Licence Number: LGKZN0403002170
9)	Vehicle Type: N	IINIBUS TAXI	10)	1 X 9-16 (SEATED) + 0 (STANDING)
11)	Region: UMGU	IGUNDLOVU		
12.1	20018322068U0	0053123 - WOODLANDS TO FREEDOM SQUARE		
		ANDS TERMINUS - COMMUNITY HALL ROAD (KPR012: T -ADJACENT LIBRARY(KPC0009).	2) TO FREEDOM	I SQUARE TERMINAL NO.2 OFF CHURCH STREET (KPC0001) OLD
	COMMUNITY HA (GREYTOWN),C	ILL, CEDAR, OTTOS BLUFF, CHOTA MOTALA (OLD GR HURCH.	EYTOWN ROAD	D) TO NORTHDALE HOSPITAL, BHAMBHATHA
				TREET ADJACENT LIBRARY (KPC0009) TO OLD MARKET, TOS BLUFF, CEDAR, MELSETTER, COMMUNITY HALL.
	HOSPITALBHAN B. COMMUNITY C. COMMUNITY	UTINGS: HALL,CAMPHOR OTTOS BLUFF,SITE 11,RETURN TO (IBATHA(GREYTOWN),CHURCH. HALL CEDAR,OTTOS BLUFF, ROYSTON,MAANING JA HALL, CEDAR, OTTOS BLUFF, ROYSTON MANNING JA HALL, CEDAR OTTOS BLUFF ROYSTON MANNING JA	SUKLWANA(EAS ABU NDLOVU (L	ST)CHURCH OOP) RETIEF, CHURCH
	HALL B. OLD MARKET	, LANGALIBALELE(LONGMARKET),MASUKWANA STRI		NNING ROYSTON OTTOS BLUFF,CEDAR, MELSETTER, COMMUNITY INING ROYSTON OTTOS BLUFF SITE 11,RETURN TO OTTOS BLUFF
	CAMPHOR, COM RESTRICTION: BETWEEN OTTO	IMUNITY HALL. DS BLUFF ROAD AND NORTHDALE HOSPITAL,ONLY O	FF - LOADING (OF PASSENGERS IS PERMITTED.

1			
3	transport	GAZETTE	
9	Department: Transport	LGKZNG46-2023-FEB	
~	Province of KwaZulu-Natal	REGION: ALL	
1)	Application Number: APP0150712	2) Gazette Number: LGKZNG46-2023-FEB	
3)	Applicant: PS LUSHABA ID NO. 8702055588084	4) Applicant Address: PO. BOX 54	
	Association: GAMALAKHE TAXI OWNERS ASSOCIA	ION PORT SHEPSTONE	
5)	Existing Licence Holder: NOT APPLICABLE ID NO. NOT APPLICABLE	4249 6) Existing Licence Holder Address: NOT APPLICABLE	
7)	Type of application: NEW OPERATING LICENCE	8) Operating Licence Number: NOTAVAILABLE	
9)	Vehicle Type: MINIBUS	10) 1 X 15 (SEATED) + 0 (STANDING)	
11)	Region: UGU-OGWINI		
12.1	2206EX22067A00055114 - GAMALAKHE TO PORT SHEPST	DNE VIA SHELLY BEACH ROUTE DESRIPTION:	
	PROCEED TO R620, TURN RIGHT ONTO R012, TURN LEF SHEPSTONE STREET AND BACK, TURN LEFT ONTO RYD LEFT ONTO MBANGO VALLEY AND BACK, TURN LEFT ON ROAD, TURN RIGHT ONTO N2 AND BACK TO R102, TURN	RAIGHT TO ST MICHAELS USING KNOX GORE ROAD, TURN LEFT ONTO MARINE DRIVE, ONTO BAZLEY STREET, TURN RIGHT ONTO REYNOLD STREET, TURN LEFT ONTO DENNIS I'S TREET, TURN LEFT ONTO BAZLEY STREET, TURN LEFT ONTO REYNOLD STREET, TURN TO ALBERVILLE ROAD, TURN LEFT ONTO UMZIMKHULU SUGAR MILL ROAD /OLD DURBAN EFT ONTO MAIN HARDING THROUGH ESCOMBE STREET, TURN RIGHT ONTO REYNOLD INTO R102/ N2,TURN LEFT ONTO R620 BACK TO GAMALAKHE USING THE ROUTE MENTIONED	
	STOPPING POINTS.		
	PASSENGERS IN THE FOLLOWING AREA:- ST MICHAELS DRIVE IN NASH SERVICE STATION, ESAVIDI TECHNICAL SHEPSTONE PROVINCIAL HOSPITAL, PORT SHEPSTONE SCHOOL, PORT SHEPSTONE JUNIOR PRIMARY, PORT SI SHEPSTONE PRIMARY, PORT SHEPSTONE SECONDARY	QINABOUT, ESIGEDLENI, KWAXABA AND THEMBELIHLE PICKING AND DROPPING OFF SURF BAY, MYOLA, BEAXH TERMINUS, DAWN VIEW, OLD MAC DONALD, SHELLY BEACH, JOLLEGE, ZEBRA-MBANGO VALLEY, OGWINI REGIONAL OFFICE, PICKS PAY, PORT POST OFFICE SHOPRITE CHECKERS, O.K. FURNITURE STORE, PORT SHEPSTONE HIGH EPSTONE SENIOR PRIMARY, SUID-NATAL HOERSKOOL, SUID-NATAL PRIMERE SKOOL, PORT SCHOOL, JAI HINDU PRIMARY, R.A. ENGAR PRIMARY, MARBURG PRIMARY, MERLEWOOD DARY, MERLEWOOD PRIMARY AND MERLEWOOD PRE-PRIMARY SCHOOL. DECISION:	
12.2	2206EX22067A00056412 - GAMALAKHE TO PORT SHEPST	ONE ROUTE DESCRIPTION:	
	FROM GAMALAKHE TOWNSHIP, TURN LEFT ONTO IZOTSHA/ OLD MAIN BUSHVALE ROAD, TURN RIGHT ONTO R102, TURN LEFT ONTO MAIN HARDI ROAD TO ESCOMBE STREET, TURN RIGHT ONTO AIKEN STREET, TURN LEFT ONTO REYNOLD STREET, TURN LEFT ONTO BAZLEY STREET, TURN RIGHT ONTO N2/R102, TURN LEFT ONTO R620, TURN LEFT ONTO MARINE DRIVE, TURN LEFT TO MARGATE TOWN, TURN RIGHT ONTO FRASMUS ROAD, PROCEED ONTO WARTSKI DRIVE, PROCEED TO ROOSEVELDT ROAD, TURN LEFT ONTO DARGATE TOWN, TURN RIGHT ONTO BOB LOCK ROAD, TURN ONTO LOUIS BOTH AVENUE, TURN LEFT ONTO LINKS ROAD, TURN LEFT ONTO DBOB LOCK ROAD, AND TURN RIGHT ONTO BOB LOCK ROAD, TURN ONTO LOUIS BOTH AVENUE, TURN LEFT ONTO LINKS ROAD, PROCEED TO BOBBY LOCK ROAD, AND TURN RIGHT ONTO BUSHVALE ROAD OR FROM BOBBY LOCK ROAD TURN RIGHT TO LINKS ROAD, TURN LEFT TO TEDDER ROAD, PROCEED TO ALEXANDER ROAD, T LEFT ONTO BUSHVALE ROAD TO GAMALAKHE OR BACK TO PORT SHEPSTONE. STOPPING POINTS PICK UP AND DROP OF PASSENGERS FROM T FOLLOWING AREAS: GAMALAKHE TOWNSHIP, INKULU, QINABOUT, SEIGEDLENI, KWAXABA, EMQOLOMBENI, MARBURG, PORT SHEPSTONE TOWN ZEBRA / MBANGO VALLEY, OGWINI REGIONAL OFFICE, NASH SERVICE STATION, PORT SHEPSTONE / ESAVIDI TECHNICAL COLLEGE, PORT SHEPSTONE HOSPITAL, PICK 'N PAY, PORT SHEPSTONE POST OFFICE, O.K. FURNITURE, SHOPRITE CHECKERS, OLD MAC DONALD, DAWN VIEW, BEACH TERMINUS, MYOLA, SURF BAY, ST MICHAEL'S SHELLY BEACH, ESKOM, IVUNGU, IKOMITI EZINYONINI, MANABA FEDERATED TIMBERS, BP GARRAGE, ENGINE GARAGE, SPAR SUPERMARKET, MANBAB, ENKONGWENI, MARGATE TOWN, CHECKERS, SHOPRITE CHECKERS, SHOPRITE CHECKERS, SHOPRIT CHECKERS, CHECKERS, MARGATE POLICE STATION, PICK 'N PAY, VILLAGE OF HAPPINESS, MARGATE SPORTS SCHOOL, MARGATE PROVINCIAL HOSPITAL, MARGATE PRE-PRIMARY, MARGATE PRIMARY, MARGATE AIRPORT, SOUTH COAST ACADEMY, KWAGXAGXA, EZINSIMBINI/ LUSTRE PLATING, KWAMALANDELA, MARGATE E EXTENSION 387.		
12.3	2206EX22067A00056413 - GAMALAKHE TO PORT SHEPST	DNE VIA IZOTSHA	
124	FROM GAMALAKHE TOWNSHIP PROCEED TO LAMALIA, TURN LEFT ONTO IZOTSHA/ BUSHVALE ROAD, PROCEED TO MARBURG, TURN LEFT ONTO HARDING ROAD/ N2 AND BACK, TURN LEFT ONTO UMZIMKHULU SUGAR MILL ROAD, TURN RIGHT ONTO ALBERSVILLE ROAD, TURN RIGHT ONTO MBANGO VALLEY ROAD AND BACK, TURN RIGHT ONTO ALBERSVILLE ROAD, PROCEED ONTO REYNOLD STREET, TURN RIGHT ONTO DENNIS PORT SHEPSTONE STREET, PROCEED TO MARINE DRIVE AND BACK, TURN RIGHT ONTO REYNOLD STREET, TURN LEFT ONTO BAZLEY STREET, TURN LEFT ONTO R102, TURN LEFT ONTO MURINE DRIVE AND BACK, TURN RIGHT ONTO REYNOLD STREET, TURN LEFT ONTO BAZLEY STREET, TURN LEFT ONTO R102, TURN LEFT ONTO ALBERSVILLE ROAD, PROCEED ONTO REYNOLD STREET AND BACK TO GAMALAKHE. STOPPING POINTS: GAMALAKHE - MARGATE TAXI OWNERS ASSOCIATION'S TAXIS TRANSPORT PASSENGERS FROM GAMALAKHE TOWNSHIP, IMKULU, QINABOUT, ESIGEDLENI, EMOOLOMBENIAND THEMBALIHLE FULL OF PASSENGERS PICKING AND DROPPING OF PASSENGERS IN THE FOLLOWING AREA: IZOTSHA, EMNQAMULEZWENI, SKOGHEIM, MARBURG BATES AND PORT SHEPSTONE TOWN, PICK AND DROP OFF LEARNERS AT MARBURG SECONDARY, MELERWOOD SECONDARY, MERLEYWOOD PRIMARY, MERLEWOOD PRE-PRIMARY. MARBURG PRIMARY, R.A ENGAR PRIMARY, PORT SHEPSTONE PRIMARY, JAI HINDU PRIMARY, PORT SHEPSTONE SECONDARY, PORT SHEPSTONE JUNIOR AND SENIOR PRIMARY, SUID-NATAL HOERSKOOL, PORT SHEPSTONE PRIMARY, JAI HINDU PRIMARY, PORT SHEPSTONE SHEPSTONE HIGH SCHOOL, PICK 'N PAY, PORT SHEPSTONE POST OFFICE, O.K. FURNITURE, SHOPRITE CHECKERS AND BACK TO GAMALAKHE TOWNSHIP.		
12.4	2206EX22067A00056418 - GAMALAKHE VIA MARGATE TO		
	MARGATE USING MARINE DRIVE, TURN RIGHT ONTO ER ALEXANDER ROAD, TURN RIGHT ONTO TEDDER STREE ROAD, PROCEED TO ROOSEVELDT STREET, WARSTKI D LEFT ONTO BAZLEY STREET, TURN RIGHT ONTO CONNIS STREET, AND BACK TO RYDER STREET, TURN RIGHT ON STREET, TURN LEFT ONTO MBANUO VALLEY ROAD AND ROAD, TURN RIGHT ONTO N2 AND BACK. TURN LEFT ON THE SAME ROUTE AS MENTIONED ABOVE. STOPPING PI PASSENGERS FROM THE FOLLOWING AREAS: CHECKEI CHECKERS, MARGATE SPORTS SCHOOL, MARGATE PRI MARGATE AIRPORT, EZIMSIMBINI, /LUSTRE PLATINU, KW EZINYOWINI, KOMITI, ST MICHAEL'S, SURF BAY, ESKOM, SERVICE STATION, PORT SHEPSTONE/ESYIDI TECHNIC, N'PAY, PORT SHEPSTONE HIGH SCHOOL, PORT SHEPST SENIOR PRIMARY, SUID NATAL HOER SKOOL, PORT SHE	XIS FROM THEIR PICK UP POINT IN MARGATE TOWN PICK UP PASSENGERS FROM MUS ROAD, PROCEED TO WARSTKI DRIVE, ROOSEVELDT STREET, TURN RIGHT ONTO PROCEED TO LOUIS BOTHA AVENUE, LINKS ROAD, BOBBY LOCK AND BACK TO PETER RIVE, TURN LEFT ONTO R620, PROCEED TO MARINE DRIVE, TURN RIGHT ONTO R102, TURN R STREET, TURN LEFT ONTO REYNOLD STREET, TURN LEFT ONTO DENNIS SHEPSTONE TO ESCOMBE STREET, TURN LEFT ONTO ROBINSON STREET, TURN LEFT ONTO REYNOLD BACK, TURN LEFT ONTO ALBERSVILLE ROAD, TURN LEFT ONTO UMZIMKHULI/OLD DURBAN IO MAIN HARDING ROAD, PROCEED TO ESCOMBE STREET, RETURN TO MARGATE USING INTS: OUR TAXIS FROM OUR PICK UP POINTS IN MARGATE PICK UP AND DROP OFF S, PRIDE AND PRIDE, MARGATE TOWN, MARGATE POLICE STATION, PICK 'N PAY, SHOPRITE - PRIMARY, VILLAGE OF HAPPINESS, MARGATE POLICE STATION, PICK 'N PAY, SHOPRITE - PRIMARY, VILLAGE OF HAPPINESS, MARGATE POLICE STATION, PICK 'N PAY, SHOPRITE - DRIMARY, VILLAGE OF HAPPINESS, MARGATE POLICE STATION, PICK 'N PAY, SHOPRITE - DRIMARY, VILLAGE OF HAPPINESS, MARGATE POLICE STATION, PICK 'N PAY, SHOPRITE - DRIMARY, VILLAGE OF HAPPINESS, MARGATE POLICE STATION, PICK 'N PAY, SHOPRITE - DRIMARY, VILLAGE OF HAPPINESS, MARGATE POLICE STATION, PICK 'N PAY, SHOPRITE - DRIMARY, VILLAGE OF HAPPINESS, MARGATE POLICE STATION, PICK 'N PAY, SHOPRITE - DRIMARY, VILLAGE OF HAPPINESS, MARGATE POLICE STATION, PICK 'N PAY, SHOPRITE - DRIMARY, DILLA, WOAL, BEACH TERMINUS, DRIVE INN, DAWN VIEWOLD MAC DONALD, NASH L COLLEGE, DUWINI REGIONAL OFFICE, OSLO BEACH, /ZEBRAY UMBAUGO VALLEY, PICK DNE PROVINCIAL HOSPITAL, PORT SHEPSTONE JUNIOR PRIMARY, PORT SHEPSTONE 'STONE SENIOR PRIMARY, PORT SHEPSTONE PRIMARY, PORT SHEPSTONE SECONDARY, MERLEWOOD SECONDARY, MARBURG SECONDARY, AND TE. DECISION: APPROVED.	

	Department:	GAZETTE LGKZNG46-2023-FEB
	Transport Province of KwaZulu-Natal	REGION: ALL
12.5	2206EX2206EZ00055111 - GAMALAKHE TO MARGATE.	
	FROM GAMALAKHE TAXI RANK, TURN RIGHT INTO BUSHVALE ROAD, TURN LEFT INTO BOBBY LOCK, TUR TURN LEFT ONTO LOUIS BOTHA AVENUE, TURN RIGHT INTO BOBBY LOCK, TURN, RIGHT ONTO LINKS RO PASS SEASLOPES, PROCEED TO WARTSKI DRIVE, THROUGH ERASMUS ROAD, TURN RIGHT ONTO MARI MARINE DRIVE, TURN RIGHT ONTO R102, TURN LEFT ONTO BAZLEY STREET, TURN LEFT ONTO REYNOL SHEPSTONE STREET AND BACK, TURN LEFT ONTO RYDER STREET, TURN RIGHT ONTO ESCOMBE STRE ONTO MBANGO VALLEY ROAD AND BACK TO ALBERSVILLE ROAD, TURN LEFT ONTO UMZIMKHULU SUGA RIGHT ONTO R102 AND BACK, TURN LEFT ONTO MAIN HARDING ROAD OR PROCEED TO R102 AND BACK	DAD, TURN RIGHT ONTO ROOSEVELDT ROAD, NE DRIVE, PROCEED TO R620 THROUGH TO D STREET, TURN LEFT ONTO DENNIS IET, TURN LEFT ONTO REYNOLD, TURN LEFT AR MILL ROAD PROCEED TO MARBURG, TURN
	STOPPING POINTS.	
	FROM GAMALAKHE TOWNSHIP, INKULU, QINABOUT, ESIGEDLENI, EMQQLOMBENI, ESIKHALENI, THEMBA UP AND DROPPING OFF PASSENGERS IN THE FOLLOWING AREA: MARGATE EXTENSION 387, EZINSIMBI HOSPITAL MARGATE SPORT SCHOOL, MARGATE PRE-PRIMARY SCHOOL, MARGATE PRIMARY SCHOOL, STATION, VILLAGE OF HAPPINESS, CHECKERS, PICK N PAY, SHOPRITE CHECKERS, KWAMALANDELA, KV EZINYONINI, IVUNGU, IKOMITI ST MICHAEL'S SURF BAY, SHELLY BEACH, MYOLA BEACH TERMINUS, OLD SERVICE STATION, PORT SHEPSTONE / ESAVIDI TECHNICAL COLLEGE, OGWINI REGIONAL OFFICE, OSLI PAY, PORT SHEPSTONE PROVINCIAL HOSPITAL, PORT SHEPSTONE POST OFFICE, SHOPRITE CHECKERS SHEPSTONE HIGH SCHOOL, PORT SHEPSTONE SECONDARY SCHOOL, JAIHINDU PRIMARY SCHOL, PRIMARY SCHOOL, PORT SHEPSTONE SECONDARY SCHOOL, JAIHINDU PRIMARY SCHOL, PRIMARY SCHOOL, RA ENGAR PRIMARY SCHOOL, MERLEWOOD SECONDARY SCHOOL, MERLEWOOD SKOOL, AND BACK.	/ LUSTRE PLATING, MARGATE PRIVATE SOUTH COAST ACADEMY, MARGATE POLICE VAGXAGXA, ENKONGWENI, MANABA, MAC DONALD, DRIVE-IN, DAWN VIEW, NASH O BEACH, ZEBRA/MBANGO VALLEY, PICK 'N S IN PORT SHEPSTONE TOWN, PORT RIMARY, SUID-NATAL HOERSKOOL, PORT MARBURG SECONDARY SCHOOL, MARBURG
12.6	2206EX2206EZ00056417 - GAMALAKHE VIA MARGATE VIA IVUNGU/ST MICHAEL/SHELLY BEACH/IZOTSHA	
	FROM GAMALAKHE TOWNSHIP OUR TAXIS PROCEED ONTO LAMALIA STRAIGHT TO ST MICHAEL'S, TURN ESKOM, SHELLY BEACH AND BACK STILL USING MARINE DRIVE, TURN LEFT INTO MARGATE TOWN, TURI TO WARSTKI DRIVE ONTO ROOSEVELDT STREET PICKING UP AND DROPPING OF PASSENGERS, PROCE LOCK AND BACK, USING THE SAME ROUTE AS MENTIONED - ABOVE BACK TO GAMALAKHE TOWNSHIP, S ASSOCIATION'S TAXIS PICK UP AND DROP OFF PASSENGERS FROM GAMALAKHE TOWNSHIP, INKULU, T QIMAABOUT, ESIGEDLENI, KWAXABA, ST MICHAELS, SHELLY BEACH, IVUNGU EZINYONINI, MANABA, ENK HAPPINESS, MARGATE PRIVATE HOSPITAL, MARGATE SPORT SCHOOL, MARGATE PRE-PRIMARY, MARG AND EZINSIMBINI, LUSTRE PLATING OR VIA ZOTSHA USING BUSHYVALE ROAD ZOTSHA, TURN RIGHT ON DRIVE TO MARGATE.	N RIGHT ONTO ERASMUS ROAD, PROCEED ED ONTO TEDDER STREET, ACROSS BOBBY TOPPING POINTS: MARGATE - GAMALKHE HEMBALIHLE, EMOOLOMBENI, ENSAMUWINI, KONGWENI, MARGATEIN TOWN, VILLAGE OF ATE PRIMARY, SOUTH COAST ACADEMY,
12.7	KZPRERC272493/1 - 1.4 GAMALAKHE TO MARGATE	
	ALTERNATE ROUTE 2	
	FORWARD JOURNEY	
	FROM APPROVED TAXI RANK IN GAMALAKHE, FOLLOW ROUTE AS PER 1.4 ABOVE UP TO R620 AT ST MIC ALONG D202, TURN LEFT INTO AND ALONG HILLSIDE CRESC., NOLANGENIRD 5 — 84, FAIRWAY 1 — 17 TO 5 // VIENNA DR, BOND AVE // TURN RIGHT INTO AND ALONG MIRE DR, TURN RIGHT INTO AND ALONG ON UVONGO — TURN RIGHT INTO AND ALONG WADEBRIDGE RD, TURN LEFT INTO AND ALONG PIONEER RD OFF EN ROUTE RETURN TO UVONGO DR TURN RIGHT INTO AND ALONG MAINE DR, TURN LEFT INTO AND ALONG DR TURN RIGHT INTO AND ALONG PONEER RD OFF EN ROUTE RETURN TO UVONGO DR TURN RIGHT INTO AND ALONG R620 PICK UP AND DROP OFF A SEASLOPES RD, TURN LEFT INTO AND ALONG AZALEA ST 9, 93, TURN LEFT INTO AND ALONG FLAMBOYANT AVE — PICK INTO AND ALONG WINGATE AVE, TURN LEFT INTO AND ALONG RAULY RD 36 —42 PICK UP AND DROP OFF EN ROUT RETIEF ST 67 — 29, TURN LEFT INTO AND ALONG RAULY RD 36 —42 PICK UP AND DROP OFF EN ROU RETIEF ST 67 — 29, TURN LEFT INTO AND ALONG ROOSEVELDT ST, TURN LEFT INTO AND ALONG VAN MC CULLUM RD 89 — 1, TURN RIGHT INTO AND ALONG JAN SMUTS AND BACK, PROCEED TO LOUIS BO ALONG MAUREEN ST, TURN LEFT INTO AND ALONG JAN SMUTS AND BACK, PROCEED TO LOUIS BO ALONG TEDDER AVE / SHEPSTONE AVE 10 — PICK UP AND DROP OFF FINT RIGHT INTO AND ALONG ROOSEVELDT ST, TURN LEFT INTO AND ALONG LEO TO LOUIS BO ALONG TEDDER AVE / SHEPSTONE AVE 10 — PICK UP AND DROP OFF FINT OAND ALONG GUNROR EVE 2 — 28 PI PUBLIC LIBRARY, TURN RIGHT INTO AND ALONG NORTH DR 26, TURN LEFT INTO AND ALONG STURTGUE NORTH DR — PICK UP AND DROP OFF NEXT TO AND ALONG STURTGUE NORTH DR — PICK UP AND DROP OFF NEXT TO SAND RIGHT INTO AND ALONG NORTH DR 27 , 2, PROCEED TO SEAVIEW RO 67 - 24, TUR LEFT INTO AND ALONG WARTSKI DR — PICK UP AND DROP OFF NEXT TO SHOPRITE — TURN RIGHT INTO AND ALONG WARTSKI DR — PICK UP AND DROP OFF NEXT TO SHOPRITE — TURN RIGHT INTO AND ALONG WARTSKI DR — PICK UP AND DROP OFF NEXT TO SHOPRITE — TURN RIGHT INTO AND ALONG WARTSKI DR — PICK UP AND DROP OFF NEXT TO SHOPRITE — TURN RIGHT INTO AND ALONG WARTSKI DR — PICK UP AND DROP OFF NEXT TO SHOPRITE — TURN RIGHT INTO AND ALONG W	D VENICE DR / BERON DR / GRINDEWALD DR STEN DR 28, 32 PICK UP AND DROP OFF AT /UVONGO DR / D687 PICK UP AND DROP LONG R620 TURN RIGHT INTO AND ALONG EFT INTO AND ALONG BAUHANIA AVE 15, UP AND DROP OFF EN ROUTE TURN LEFT F EN ROUTE PROCEED INTO AND ALONG TE TURN RIGHT INTO AND ALONG PIET IEKERK ST, TURN RIGHT INTO AND ALONG NARD ST / BERMAN RD, TURN RIGHT INTO THA AVE 2 26, TURN LEFT INTO AND ALONG DROP OFF PEXT OT MARGATE ESSE DR, TURN LEFT INTO AND ALONG LONG JENKINS, PROCEED TO CAMPBELL RD N RIGHT INTO AND ALONG VALLEY RD, TURN
	RETURN ROUTE	
12.8	RETURN TO GAMALAKHE TOWNSHIP GENERALLY ALONG THE FORWARD ROUTE IN REVERSE. KZPRERC2740533 - 1.5 GAMALAKHE TO SOUTH COAST MALL	
	FORWARD ROUTE	
	FROM APPROVED TAXI RANK IN GAMALAKHE, TURN LEFT INTO AND ALONG RAY NKONYENI ROAD, PRO ROAD, AT THE TRAFFIC CIRCLE, YIELD LEFT, PROCEED INTO AND ALONG D2125 WHICH BECOMES P482, ALONG P200, TURN RIGHT INTO AND ALONG P55, PROCEED WITH P55, TURN RIGHT ONTO ROUND ABOU PICK UP AND DROP OFF NEXT TO SOUTH COAST TOYOTA — RETURN AND TURN LEFT ONTO ROUND — A TURN LEFT ONTO SOUTH COAST MALL PICK UP AND DROP OFF ZONE — PICK UP AND DROP OFF AT SO	PROCEED WITH P482, TURN LEFT INTO AND T, TURN LEFT TO SOUTH COAST TOYOTA — ABOUT, TURN RIGHT INTO AND ALONG P55,
	RETURN JOURNEY	
12.9	RETURN TO GAMALAKHE TOWNSHIP GENERALLY ALONG THE FORWARD ROUTE IN REVERSE. KZPRERC2740582 - 1.6 GAMALAKHE TO SHELLY BEACH	
12.9	FORWARD JOURNEY	
	FROM APPROVED TAXI RANK IN GAMALAKHE TOWNSHIP, TURN LEFT INTO AND ALONG RAY NKONYENI Å AT TRAFFIC, CIRCLE YIELD LEFT, PROCEED TO D2125 WHICH BECOMES P482, PROCEED WITH P482, CR ALONG R620 — PICK UP AND DROP OFF NEXT TO ST MICHAEL'S — ON — SEA, ABRIE SPIES, ESKOM AND ZONE.	OSS P200 ONTO D202, TURN LEFT INTO AND
	RETURN JOURNEY	
	RETURN TO GAMALAKHE TOWNSHIP GENERALLY FOLLOWING THE FORWARD ROUTE IN REVERSE.	

		transport		GAZETTE LGKZNG46-2023-FEB
	AND SAUL	Transport Province of KwaZulu-Natal		REGION: ALL
12.10	KZPRERC27406	31 - 1.7 GAMALAKHE TO EXT 3, 7 & 8		I
12.10	FORWARD JOUR			
	FROM APPROVE TRAFFIC CIRCLI PROCEED WITH LEFT INTO AND AVE, TURN LEFT FLAMBOYANT A CROSS WINGAT	ED TAXI RANK IN GAMALAKHE, TURN LÉ E YIELD LEFT, PROCEED INTO AND ALC P200, TURN LEFT INTO AND ALONG B& ALONG WARTSKI DR / ROOSEVELDT S INTO AND ALONG ALEXANDER AVENI VE, AZALEA ST 9, 93, BAUHANIA AVE 11 E AVE, PROCEED TO QUARRY RD — P	EFT INTO AND ALONG RAY NKONYENI ROAD, PR ING D2125 WHICH BECOMES P482, PROCEED WI D8BY LOCK, PROCEED TO SHEPSTONE AVENUE I — PICK UP AND DROP OFF EN ROUTE — TURN E, TURN RIGHT INTO AND ALONG WINGATE AVE I, TURN LEFT INTO AND ALONG FIR AVE 10, TURI CK UP AND DROP OFF EN ROUTE — TURN LEFT	ITH P482, TURN RIGHT INTO AND ALONG P200, - PICK UP AND DROP OFF EN ROUTE — TURN I RIGHT INTO AND ALONG TEDDER / JELLICOE ENUE, TURN RIGHT INTO AND ALONG N RIGHT INTO AND ALONG BAUHANIA AVE 45,
	RETURN ROUTE			
42.44			NG THE FORWARD ROUTE IN REVERSE.	
12.11		29 - CHARTER SERVICE		
				ULU — NATAL UNLY.
12.12		SETTING DOWN OF PASSENGERS ALC 78 - 1.1 GAMALAKHE TO MARGATE	NG THE ROUTE.	
12.12	FORWARD ROU			
	FROM APPROVE THE TRAFFIC CI BUSHYVALE RD ROUTE TURN LE LEFT INTO AND PROCEED WITH	ED TAXI RANK IN GAMALAKHE TOWNSH RCLE YIELD LEFT, PROCEED INTO AND TURN LEFT INTO AND ALONG BOBBY FT INTO AND ALONG LOUIS BOTHA AV ALONG TEDDER AVE, TURN RIGHT INT WARTSKI DR PICK UP AND DROP OFF	IIP, TURN LEFT INTO AND ALONG RAY NKONYEN) ALONG D2125 WHICH BECOMES P482, PROCEE LOCK, TURN RIGHT INTO AND ALONG TEDDER A E, TURN RIGHT INTO AND ALONG BOBBY LOCK, O AND ALONG ROOSEVELDT ST, PASS SEASLOF NEXT TO MARGATE HOSPITAL AND SHOPRITE C PICK N PAY TURN LEFT INTO MARGATE / EMOYE	ED WITH P482, TURN RIGHT INTO AND ALONG IVE AND BACK PICK UP AND DROP OFF EN TURN RIGHT INTO AND ALONG LINKS RD, TURN 2E PICK UP AND DROP OFF AT SEASLOPE HECKERS - TURN RIGHT INTO AND ALONG
	RETURN JOURN	EY		
	RETURN TO GAI	MALAKHE TOWNSHIP GENERALLY ALO	NG THE FORWARD ROUTE IN REVERSE.	
12.13	KZPRERC27408	27 - 1.2 GAMALAKHE TO PORT SHEPST	ONE / SHELLY BEACH	
	FORWARD ROU	TE		
	WITH R620 PICK OFF NEXT TO PO TURN LEFT INTO SHEPSTONE JU	LIP AND DROP OFF ALONG R620 TURN DRT SHEPSTONE HIGH SCHOOL, PORT O AND ALONG REYNOLDT ST, TURN LE NIOR / SENIOR PRIMARY, SUID NATAL I	O ST MICHAEL'S USING KNOX GORE RD, TURN I RIGHT INTO AND ALONG R102, TURN LEFT INTO SHEPSTONE HOSPITAL, HIBISCUS HOSPITAL, T FT INTO AND ALONG DENNIS SHEPSTONE ST PIC HIGH SCHOOL RETURN AND TURN LEFT INTO AN NTO AND ALONG ESCOMBE ST / NELSON MANDE	D AND ALONG BAZLEY ST PICK UP AND DROP URN RIGHT INTO AND ALONG CONNOR ST, CK UP AND DROP OFF NEXT TO PORT UD ALONG RYDER ST PICK UP AND DROP OFF
	RETURN JOURN	EY		
	RETURN TO GA	MALAKHE TOWNSHIP GENERALLY ALO	NG THE FORWARD ROUTE IN REVERSE.	
12.14	KZPRERC27408	76 - 1.3 GAMALAKHE TO PORT SHEPST	DNE	
	FORWARD ROU	TE		
	EMQOLOMBENI, INTO AND ALON LEFT INTO AND	NSANGWINI, MADLALA, OKHALWENI, 1 G L1025 AND BACK TO D916, AT THE TI	GHT INTO AND ALONG RAY NKONYENI RD, (D91 HAFENI, QINABOUT, MSIKABA, RETURN AND PR RAFFIC CIRCLE YIELD LEFT, PROCEED INTO AND N ROUTE TURN RIGHT INTO AND ALONG N2, TU	OCEED INTO AND ALONG D916, TURN LEFT DALONG D2125, WHICH BECOMES P482, TURN
	RETURN JOURN	EY		
	RETURN TO GA	MALAKHE TOWNSHIP GENERALLY ALO	NG THE FORWARD ROUTE IN REVERSE.	
12.15	KZPRERC27409	25 - 1.4 GAMALAKHE TO PORT SHEPST	DNE	
	FORWARD ROU	TE		
	PROCEED TO D ROUTE PROCEE HLANGANANI PP LEFT INTO AND NEXT TO JAI HIM BACK PICK UP A AND ALONG DEI	2125 WHICH BECOMES P482, PROCEEL ID WITH BUSHYVALE RD, TURN LEFT IN IMARY / MERLEWOOD PRE- PRIMARY, ALONG UMZIMKHULU SUGAR MILL RD ID AND PORT SHEPSTONE SECONDAR IND DROP OFF NEXT TO PORT SHEPST NNIS SHEPSTONE ST - PICK UP AND DF	ET INTO AND ALONG RAY NKONYENI RD (D916) TO LAMALIA, TURN LEFT INTO AND ALONG BUS ITO AND ALONG N2 AND BACK PICK UP AND DRU MARBURG SECONDARY, MARBURG PRIMARY, F (P464), TURN RIGHT INTO AND ALONG PELICAN, Y PROCEED WITH ALBERSVILLE RD, TURN RIGH ONE PRIMARY - TURN RIGHT INTO AND ALONG I COP OFF NEXT TO PORT SHEPSTONE JUNIOR / S PROCEED INTO PORT SHEPSTONE TAXI RANK.	SHYVALE RD PICK UP AND DROP OFF EN OP OFF NEXT TO MERLEWOD SECONDARY, A ENGAR PRIMARY, JAI HIND PRIMARY TURN / ALBERSVILLE RD PICK UP AND DROP OFF IT INTO AND ALONG MBANGO VALLEY RD AND MEMORIAL / REYNOLDT ST, TURN RIGHT INTO SENIOR PRIMARY, SUID - NATAL HIGH SCHOOL –
	RETURN JOURN	EY		
	RETURN TO GAI	MALAKHE TOWNSHIP GENERALLY ALO	NG THE FORWARD ROUTE IN REVERSE.	

		transport Department: Transport Province of KwaZulu-Natal	GAZETTE LGKZNG46-2023-FEB REGION: ALL			
12.16	KZPRERC27409	74 - 1, 5 GAMALAKHE TO MARGATE / IZOTSHA / IV	UNGU /ST MICHAELS / SHELLY BEACH			
	FORWARD ROU	TE				
	NSANGWINI, QI AT MSIKABA, TU ONTO D21251 / I ALONG R620 / M ALONG P196 PIC SHELLY BEACH INTO AND ALON CHECKERS, MA TURN RIGHT OM	ABOUT, ESIGEDLENI, KWAXABA, KWAMADLALA IRN RIGHT ONTO P55, TURN RIGHT ONTO R620, F 2482, TURN LEFT ONTO P200 PICK UP AND DROP ARINE DR, OR ALTERNATIVELY FROM LZOTSHA K UP AND DROP OFF EN ROUTE TURN RIGHT ON PICK UP AND DROP OFF OPPOSITE ESKOM, SUR G UPLANDS / ERASMUS RD PICK UP AND DROP C GATE PRIVATE HOSPITAL - PROCEED ONTO WA	AND ALONG D916 - PICK UP COMMUTERS AT LNKULU, GUGULETHU, EMQOLOMBENI, JSING D916, RETURN AND TURN LEFT INTO AND ALONG L1025 PICK UP COMMUTERS ROCEED TO MARGATE / EXT 3, 7 & 8 OR ALTERNATIVELY FROM D916 PROCEED OFF EN ROUTE TURN RIGHT ONTO R39 / P55 / L2OTSHA RD, TURN RIGHT INTO AND PROCEED WITH P200, TURN RIGHT INTO AND ALONG N2, TURN LEFT INTO AND ITO R102, TURN LEFT ONTO R620 – PICK UP AND DROP OFF EN ROUTE PROCEED TO F BAY, ST MICHAEL'S, LVUNGU, MANABA TURN LEFT ONTO MARINE DR, TURN RIGHT OFF OPPOSITE OLD PRICE AND PRIDE, MARGATE POLICE STATION, PICK N PAY, RTSKI / LAWENSKI DR - TURN LEFT ONTO ROOSEVELDT / TEDDER / JELLICOE AVE, I'URN LEFT ONTO LOUIS BOTHA AVE, TURN RIGHT ONTO LAWENSKI / WARTSKI DR,			
	RETURN JOURN	EY				
	RETURN TO GA D2125 AND D916		DRWARD ROUTE IN REVERSE USING MAINLY R620, R102, P196, P200 AND P482 /			
12.17	KZPRERC27413	66 - 1.1 GAMALAKHE TO PORT SHEPSTONE				
	FORWARD JOU	RNEY				
	TRAFFIC CIRCLI TURN RIGHT IN L 1025, RETURN UP AND DROP (SKOGHEIM — T DROP OFF NEX TURN RIGHT IN WATTLE DR, TU ALONG DEEP V/	E, YIELD LEFT, PROCEED INTO AND ALONG D212 (O AND ALONG RAY NKONYENI ROAD, TURN RIG AND TURN LEFT INTO AND ALONG 02125, WHICH IFF NEXT TO IZOTSHA PRIMARY — PROCEED WIT JRN LEFT INTO AND ALONG N2 — PICK UP AND L TO HLANGANANI PRIMARY — RETURN TO N2 AN TO AND ALONG PINE ST — PICK UP AND DROP OI RN LEFT INTO AND ALONG PALM DR, N2, PROCEE ALE RD — PICK UP AND DROP OFF NEXT TO MAR – PICK UP AND DROP OFF EN ROUTE — PROCEE	ND ALONG RAY NKONYENI ROAD (0916 PROCEED WITH RAY NKONYENI ROAD, AT 5 OR ALTERNATIVELY, FROM APPROVED TAXI RANK IN GAMALAKHE TOWNSHIP, 11 INTO AND ALONG 11025 — PICK UP AND DROP OFF EN ROUTE — PROCEED WITH BECOMES P482, PROCEED WITH P482, TURN LEFT INTO AND ALONG P200 — PICK H P200 — PICK UP AND DROP OFF ALONG P200 EG IZOTSHA, EMNQAMULEZWENI, ROP OFF NEXT TO MERLEWOOD SECONDARY — PROCEED WITH N2 — PICK UP AND ID TURN LEFT INTO AND ALONG PALM DR. TURN LEFT INTO AND ALONG WATLE DR F NEXT TO MERLEWOOD SECONDARY — PROCEED WITH N2 — PICK UP AND DD TURN LEFT INTO AND ALONG PALM DR. TURN LEFT INTO AND ALONG WATLE DR F NEXT TO MERLEWOOD PRIMARY AND MERLEWOOD PRE-PRIMARY — RETURN TO ED TO MARBURG — PICK UP AND DROP OFF EN ROUTE — TURN LEFT INTO AND BURG SECONDARY — RETURN AND TURN LEFT INTO AND ALONG N2, P196 (MAIN D WITH P196, TURN LEFT INTO AND ALONG SLIPWAY ST, TURN RIGHT INTO PORT			
	RETURN JOURN	RETURN JOURNEY				
	RD TURN RIGHT OFF NEXT TO H ALONG PINE ST ALONG WATTLE ALONG P200, TL LL 025 PICK UP AND DROP OFF	INTO AND ALONG N2 — PICK UP AND DROP OFF LANGANANI PRIMARY — RETURN INTO AND ALOI — PICK UP AND DROP OFF NEXT TO MERLEWOO DR, PALM DR, N2, AT MARBURG TURN RIGHT INI IRN RIGHT INTO AND ALONG P482, PROCEED TO AND DROP OFF ALONG 1.41025 — RETURN AND 1	NTO AND ALONG SLIPWAY ST, TURN RIGHT INTO AND ALONG P196 (MAIN HARDING NEXT TO MERLEWOOD SECONDARY — PROCEED WITH N2 — PICK UP AND DROP IG N2, TURN LEFT INTO AND ALONG PALM DR, WATTLE OR, TURN RIGHT INTO AND D PRIMARY AND MERLEWOOD PRE — PRIMARY, RETURN AND TURN LEFT INTO AND TO AND ALONG P200 — PICK UP AND DROP OFF ALONG P200 — PROCEED INTO AND D2125 / RAY NKONYENI ROAD, TURN RIGHT INTO AND ALONG LL U25, PROCEED WITH 'URN RIGHT INTO AND ALONG D916, TURN LEFT INTO AND ALONG DL 039 — PICK UP AND ALONG D916, TURN RIGHT INTO AND ALONG A2413, A2410, A2409, A2408, A2407			
12.18	KZPRERC27413	66/1 - 1.1 GAMALAKHE TO PORT SHEPSTONE				
	ALTERNATE RO	UTE 1				
	CRESTON COLL TURN RIGHT IN RETURN INTO A AND ALONG DE SHEPSTONE ST LEFT INTO AND	EGE — PICK UP AND DROP OFF ALONG D440 — T TO AND ALONG RI 02, TURN LEFT INTO AND ALON ND ALONG BAZLEY ST — TURN RIGHT INTO AND NNIS SHEPSTONE ST — PICK UP AND DROP OFF T TURN LEFT INTO AND ALONG VOORTREKKER S	S PER 1.1 ABOVE UP TO SKOGHEIM, TURN RIGHT INTO AND ALONG D440 TO 'URN LEFT INTO AND ALONG MARINE DR PICK UP AND DROP OFF ALONG R620 — IG BAZLEY ST PICK UP AND DROP OFF NEXT TO PORT SHEPSTONE HOSPITAL — ALONG CONNOR ST, TURN LEFT INTO AND ALONG REYNOLDT ST, TURN LEFT INTO NEXT TO PORT SHEPSTONE JUNIOR / SENIOR PRIMARY — PROCEED WITH DENNIS T — PICK UP AND DROP NEXT TO SUID — NATAL HIGH SCHOOL —RETURN AND TURN O AND ALONG RYDER ST — PICK UP AND DROP OFF NEXT TO SHOPRITE AND TOTAL			
	RETURN JOURN	EY				
		MALAKHE TOWNSHIP GENERALLY ALONG THE FO	DRWARD ROUTE IN REVERSE.			
12.19	KZPRERC27413	66/2 - 1.1 GAMALAKHE TO PORT SHEPSTONE				
	ALTERNATE RO					
	FROM APPROVED TAXI RANK IN GAMALAKHE, FOLLOW ROUTE AS PER 1.1 ABOVE UP TO MARBURG, PROCEED INTO AND ALONG P464, PROCEED TO WHITE CITY — PICK UP AND DROP OFF NEXT TO COVENANT CHURCH — PROCEED INTO AND ALONG STRELITZIARD ST — PICK UP AND DROP OFF EN ROUTE — RETURN TO WHITE CITY, CROSS P464 AND JOIN PELICAN ST, TURN RIGHT ONTO ALBERSVILLE RD — PICK UP AND DROP OFF NEXT JAI HIND AND PORT SHEPSTONE SECONDARY — PROCEED WITH ALBERSVILLE RD, TURN LEFT INTO AND ALONG MEMORIAL / REYNOLDT ST, TURN RIGHT INTO AND ALONG RYDER ST INTO PORT SHEPSTONE TAXI RANK					
	OR					
	ALTERNATIVEL	<i>(</i>				
	PICK UP AND DI	ROP OFF EN ROUTE - PROCEED WITH DL 014 AN	S PER 1.1 ABOVE UP TO SKOGHEIM, TURN LEFT INTO AND ALONG D247, DL 014 — D TURN RIGHT INTO AND ALONG N2 — PICK UP AND DROP OFF EN ROUTE — TURN WAY ST, TURN RIGHT INTO PORT SHEPSTONE TAXI RANK.			
	RETURN JOURN	EY				
	RETURN TO GA	MALAKHE TOWNSHIP GENERALLY ALONG THE FO	DRWARD ROUTE IN REVERSE.			

12.20 KZPRERC2741366/3 - 1.1 GAMALAKHE TO PORT SHEPSTONE ALTERNATE ROUTE 3 FROM APPROVED TAXI RANK IN GAMALAKHE TOWNSHIP, FOLLOW ROUTE AS PER 1.1 ABOVE UP TO IZOTSHA, TURN RIGHT INTO AND ALONG P55, TURN RIGHT ONTO ROUND ABOUT, TURN LEFT ONTO SOUTH COAST TOYOTA PICK UP AND DILOF LIDET INTO AND ALONG R55, TURN RIGHT INTO ROUND ABOUT, TURN RIGHT INTO AND ALONG P55 PICK UP AND DROP OFF EN LEFT INTO AND ALONG RETERPROSE / LALA RD, TURN RIGHT INTO AND ALONG RANGE RD, LALA RD, ALESUND RD PICK UN NEXT TO RADID ALONG UNNY SOUTH, UGU MUNICIPALITY DISASTER MANAGEMENT CENTRE PROCEED WITH N2, TURN LEFT INTO AND RD, JOIN MITCHELL DR, PROCEED INTO AND ALONG DENNIS SHEPSTONE ST, TURN LEFT INTO AND ALONG RYDER ST, PROCEED SHEPSTONE TAXI RANK OR ALTERNATIVELY FROM APPROVED TAXI RANK IN GAMALAKHE FOLLOW ROUTE AS PER 1.1 UP TO D916, TURN RIGHT INTO AND ALONG P1200, TURN RIGH INTO AND ALONG P1200, TURN RIGH INTO AND ALONG P200, TURN RIGH N2 PICK UP AND DROP OFF ROUTE TURN LEFT INTO AND ALONG P1200, TURN RIGH N2 PICK UP AND DROP OFFE ROUTE TURN LEFT INTO AND ALONG P200, TURN RIGH N2 PICK UP AND DROP OFFE ROUTE TURN LEFT INTO AND ALONG P200, TURN RIGH N2 PICK UP AND DROP OFFE ROUTE TURN LEFT INTO AND ALONG SUDTWO ST, TURN RIGHT INTO PORT SHEPSTONE TAXI RANK. RETURN JOURNEY FROM APPROVED TAXI RANK IN PORT SHEPSTONE RETURN TO GAMALAKHE TOWNSHIP GENERALLY ALONG THE FORWARD ROUTE AS PER 1.1 ABOVE UP TO IZOTSHA, TURN RIGHT INTO AND ALONG ROUTE AS PER 1.1 ABOVE UP TO IZOTSHA, TURN RIGHT INTO AND ALONG AND PROVED TAXI RANK IN GAMALAKHE, FOLLOW ROUTE AS PER 1.1 ABOVE UP TO IZOTSHA, TURN RIGHT INTO AND ALONG AND APPROVED TAXI RANK IN GAMALAKHE, FOLLOW ROUTE AS PER 1.1 ABOVE UP TO IZOTSHA, TURN RIGHT INTO AND ALONG AND PROVED TAXI RANK IN GAMALAKHE, FOLLOW ROUTE AS PER 1.1 ABOVE UP TO IZOTSHA, TURN RI	N ROUTE — TURN DROP OFFEN ROUTE UP AND DROP OFF VD ALONG QUARRY D INTO PORT ICK UP AND DROP HT INTO AND ALONG 196, TURN LEFT
FROM APPROVED TAXI RANK IN GAMALAKHE TOWNSHIP, FOLLOW ROUTE AS PER 1.1 ABOVE UP TO IZOTSHA, TURN RIGHT INTO AND ALONG P55, TURN RIGHT ONTO ROUND ABOUT, TURN LEFT ONTO SOUTH COAST TOYOTA PICK UP AND TO SOUTH COAST TOYOTA RETURN ONTO ROUND ABOUT, TURN RIGHT INTO AND ALONG P55 PICK UP AND DROP OFF ED LEFT INTO AND ALONG R620, TURN LEFT INTO AND ALONG UMDONI ST / HAAKON ST / SANDDUNE IN AND BACK PICK UP AND DROW DADLONG ENTERPROSE / LALA RD, TURN RIGHT INTO AND ALONG RANGE RD, LALA RD, ALESUND RD PICK U NEXT TO RADIO SUNNY SOUTH, UGU MUNICIPALITY DISASTER MANAGEMENT CENTRE PROCEED WITH N2, TURN LEFT INTO AN RD, JOIN MITCHELL DR, PROCEED INTO AND ALONG DENNIS SHEPSTONE ST, TURN LEFT INTO AND ALONG RYDER ST, PROCEED SHEPSTONE TAXI RANK OR ALTERNATIVELY Into AND ALONG P55, PROCEED WITH P55 AND TURN RIGHT INTO AND ALONG LL 025 PIC OFF ALONG LL 025 TURN RIGHT INTO AND ALONG P55, PROCEED WITH P55 AND TURN RIGHT INTO AND ALONG P200, TURN RIGH N2 PICK UP AND DROP OFFEN ROUTE TURN LEFT INTO AND ALONG MAIN HARDING RD PICK UP AND DROP OFF ALONG P INTO AND ALONG SLIPWAY ST, TURN RIGHT INTO PORT SHEPSTONE TAXI RANK. RETURN JOURNEY FROM APPROVED TAXI RANK IN PORT SHEPSTONE RETURN TO GAMALAKHE TOWNSHIP GENERALLY ALONG THE FORWARD ROU INTO AND ALONG ROBIN RD / STRELITZIA RD / JACARANDA RD, PROCEED HITO AND ALONG STOTI ST, TURN RIGHT INTO AND ALONG INTO AND ALONG ROBIN RD / STRELITZIA RD / JACARANDA RD, PROCEED HARRISON RD, TURN RIGHT INTO AND ALONG INTO AND ALONG ROBIN RD / STRELITZIA RD / JACARANDA RD, PROCEED HARRISON RD, TURN RIGHT INTO AND ALONG INTO AND ALONG ROBIN RD / STRELITZIA RD / JACARANDA RD, PROCEED HARRISON RD, TURN RIGHT INTO AND ALONG INTO AND ALONG ROBIN RD / STRELITZIA RD / JACARANDA RD, PROCEED HARRISON RD, TURN LEFT INTO AND ALONG SUMDONI RD 7	N ROUTE — TURN DROP OFFEN ROUTE UP AND DROP OFF VD ALONG QUARRY D INTO PORT ICK UP AND DROP HT INTO AND ALONG 196, TURN LEFT
FROM APPROVED TAXI RANK IN GAMALAKHE TOWNSHIP, FOLLOW ROUTE AS PER 1.1 ABOVE UP TO IZOTSHA, TURN RIGHT INTO AND ALONG P55, TURN RIGHT ONTO ROUND ABOUT, TURN LEFT ONTO SOUTH COAST TOYOTA PICK UP AND TO SOUTH COAST TOYOTA RETURN ONTO ROUND ABOUT, TURN RIGHT INTO AND ALONG P55 PICK UP AND DROP OFF ED LEFT INTO AND ALONG RE20, TURN LEFT INTO AND ALONG UMDONI ST / HAAKON ST / SANDDUNE IN AND BACK PICK UP AND DROW DAD ALONG RE20, TURN LEFT INTO AND ALONG BETERPROSE / LALA RD, TURN RIGHT INTO AND ALONG RANGE RD, LALA RD, ALESUND RD PICK U NEXT TO RADIO SUNNY SOUTH, UGU MUNICIPALITY DISASTER MANAGEMENT CENTRE PROCEED WITH N2, TURN LEFT INTO AN RD, JOIN MITCHELL DR, PROCEED INTO AND ALONG DENNIS SHEPSTONE ST, TURN LEFT INTO AND ALONG RYDER ST, PROCEED SHEPSTONE TAXI RANK OR ALTERNATIVELY FROM APPROVED TAXI RANK IN GAMALAKHE FOLLOW ROUTE AS PER 1.1 UP TO D916, TURN RIGHT INTO AND ALONG LL 025 PIN OFF ALONG LL 025 TURN RIGHT INTO AND ALONG P55, PROCEED WITH P55 AND TURN LEFT INTO AND ALONG P200, TURN RIGH N2 PICK UP AND DROP OFFEN ROUTE TURN LEFT INTO AND ALONG MAIN HARDING RD PICK UP AND DROP OFF ALONG P INTO AND ALONG SLIPWAY ST, TURN RIGHT INTO PORT SHEPSTONE TAXI RANK. RETURN JOURNEY FROM APPROVED TAXI RANK IN PORT SHEPSTONE RETURN TO GAMALAKHE TOWNSHIP GENERALLY ALONG THE FORWARD ROU 12.21 KZPRERC2741366/4 - 1.1 GAMALAKHE, FOLLOW ROUTE AS PER 1.1 ABOVE UP TO IZOTSHA, TURN RIGHT INTO AND ALONG INTO AND ALONG ROBIN RD / STRELITZI ARD / JACARANDA RO, PROCEED INTO AND ALONG STOTI ST, TURN RIGHT INTO AND ALONG INTO AND ALONG ROBIN RD / STRELITZI ARD / JACARANDA ROPROCED HARRISON DR, TURN RIGHT INTO AND ALONG UMDONI RD 7 AND DROP OFF ALONG R620 - TURN LEFT INTO AND ALONG DR, TURN LEFT INTO AND ALONG SUMONI RD / STRELITZI ARD / JACARANDA ROPROCED HARRISOND RD, TURN LEFT INTO AND ALONG UMDONI RD 7 <td>N ROUTE — TURN DROP OFFEN ROUTE UP AND DROP OFF VD ALONG QUARRY D INTO PORT ICK UP AND DROP HT INTO AND ALONG 196, TURN LEFT</td>	N ROUTE — TURN DROP OFFEN ROUTE UP AND DROP OFF VD ALONG QUARRY D INTO PORT ICK UP AND DROP HT INTO AND ALONG 196, TURN LEFT
ALTERNATIVELY FROM APPROVED TAXI RANK IN GAMALAKHE FOLLOW ROUTE AS PER 1.1 UP TO D916, TURN RIGHT INTO AND ALONG LL 025 — PIO OFF ALONG LL 025 — TURN RIGHT INTO AND ALONG P55, PROCEED WITH P55 AND TURN LEFT INTO AND ALONG P200, TURN RIGH N2 — PICK UP AND DROP OFFEN ROUTE — TURN LEFT INTO AND ALONG MAIN HARDING RD — PICK UP AND DROP OFF ALONG P INTO AND ALONG SLIPWAY ST, TURN RIGHT INTO PORT SHEPSTONE TAXI RANK. RETURN JOURNEY FROM APPROVED TAXI RANK IN PORT SHEPSTONE RETURN TO GAMALAKHE TOWNSHIP GENERALLY ALONG THE FORWARD ROU 12.21 KZPRERC2741366/4 - 1.1 GAMALAKHE TO PORT SHEPSTONE ALTERNATE ROUTE 4 FROM APPROVED TAXI RANK IN GAMALAKHE, FOLLOW ROUTE AS PER 1.1 ABOVE UP TO IZOTSHA, TURN RIGHT INTO AND ALONG INTO AND ALONG ROBIN RD / STRELITZIA RD / JACARANDA RD, PROCEED INTO AND ALONG STOTT ST, TURN RIGHT INTO AND ALONG AND DROP OFF ALONG R620 - TURN LEFT INTO AND ALONG LENA RD / HARRISON DR, TURN LEFT INTO AND ALONG SUMDONI RD 7	HT INTO AND ALONG 196, TURN LEFT
FROM APPROVED TAXI RANK IN GAMALAKHE FOLLOW ROUTE AS PER 1.1 UP TO D916, TURN RIGHT INTO AND ALONG LL 025 — PIOPIOFF ALONG LL 025 — TURN RIGHT INTO AND ALONG P55, PROCEED WITH P55 AND TURN RIGHT INTO AND ALONG P200, TURN RIGH N2 — PICK UP AND DROP OFFEN ROUTE — TURN LEFT INTO AND ALONG MAIN HARDING RD — PICK UP AND DROP OFF ALONG PINTO AND ALONG SLIPWAY ST, TURN RIGHT INTO PORT SHEPSTONE TAXI RANK. RETURN JOURNEY FROM APPROVED TAXI RANK IN PORT SHEPSTONE RETURN TO GAMALAKHE TOWNSHIP GENERALLY ALONG THE FORWARD ROUTING ALTERNATE ROUTE 4 Intro AND ALONG ROBIN RD / STRELITZIA RD / JACARANDA RD, PROCEED INTO AND ALONG STOTT ST, TURN RIGHT INTO AND ALONG INTO AND ALONG GOBIN RD / STRELITZIA RD / JACARANDA RD, PROCEED INTO AND ALONG STOTT ST, TURN LEFT INTO AND ALONG UMDONI RD 7	HT INTO AND ALONG 196, TURN LEFT
OFF ALONG LL 025 TURN RIGHT INTO AND ALONG P55, PROCEED WITH P55 AND TURN LEFT INTO AND ALONG P200, TURN RIGH N2 PICK UP AND DROP OFFEN ROUTE TURN LEFT INTO AND ALONG MAIN HARDING RD PICK UP AND DROP OFF ALONG P INTO AND ALONG SLIPWAY ST, TURN RIGHT INTO PORT SHEPSTONE TAXI RANK. RETURN JOURNEY FROM APPROVED TAXI RANK IN PORT SHEPSTONE RETURN TO GAMALAKHE TOWNSHIP GENERALLY ALONG THE FORWARD ROUTE 12.21 KZPRERC2741366/4 - 1.1 GAMALAKHE TO PORT SHEPSTONE ALTERNATE ROUTE 4 FROM APPROVED TAXI RANK IN GAMALAKHE, FOLLOW ROUTE AS PER 1.1 ABOVE UP TO IZOTSHA, TURN RIGHT INTO AND ALONG INTO AND ALONG ROBIN RD / STRELITZI ARD / JACRARNAD ARD, PROCEED INTO AND ALONG STOTI ST, TURN LEFT INTO AND ALONG INTO AND ALONG SUMDON RD 7	HT INTO AND ALONG 196, TURN LEFT
FROM APPROVED TAXI RANK IN PORT SHEPSTONE RETURN TO GAMALAKHE TOWNSHIP GENERALLY ALONG THE FORWARD ROU 12.21 KZPRERC2741366/4 - 1.1 GAMALAKHE TO PORT SHEPSTONE ALTERNATE ROUTE 4 FROM APPROVED TAXI RANK IN GAMALAKHE, FOLLOW ROUTE AS PER 1.1 ABOVE UP TO IZOTSHA, TURN RIGHT INTO AND ALONG INTO AND ALONG ROBIN RD / STRELIZI RD / JACARANDA RD, PROCEED INTO AND ALONG STOTT ST, TURN LEFT INTO AND ALONG AND DROP OFF ALONG ROB1 VIEN LEFT INTO AND ALONG LENA RD / HARRISON DR, TURN LEFT INTO AND ALONG UMDON RD 7	UTE IN REVERSE.
12.21 KZPRERC2741366/4 - 1.1 GAMALAKHE TO PORT SHEPSTONE ALTERNATE ROUTE 4 ALTERNATE ROUTE 4 FROM APPROVED TAXI RANK IN GAMALAKHE, FOLLOW ROUTE AS PER 1.1 ABOVE UP TO IZOTSHA, TURN RIGHT INTO AND ALONG INTO AND ALONG ROBIN RD / STRELITZIA RD / JACARANDA RD, PROCEED INTO AND ALONG STOTT ST, TURN LEFT INTO AND ALONG AND DROP OFF ALONG R620 - TURN LEFT INTO AND ALONG LENA RD / HARRISON DR, TURN LEFT INTO AND ALONG UMDONI RD 7	UTE IN REVERSE.
ALTERNATE ROUTE 4 FROM APPROVED TAXI RANK IN GAMALAKHE, FOLLOW ROUTE AS PER 1.1 ABOVE UP TO IZOTSHA, TURN RIGHT INTO AND ALONG INTO AND ALONG ROBIN RD / STRELITZIA RD / JACARANDA RD, PROCEED INTO AND ALONG STOTT ST, TURN LEFT INTO AND ALO AND DROP OFF ALONG R620 - TURN LEFT INTO AND ALONG LENA RD / HARRISON DR, TURN LEFT INTO AND ALONG UMDONI RD 7	
FROM APPROVED TAXI RANK IN GAMALAKHE, FOLLOW ROUTE AS PER 1.1 ABOVE UP TO IZOTSHA, TURN RIGHT INTO AND ALONG INTO AND ALONG ROBIN RD / STRELITZIA RD / JACARANDA RD, PROCEED INTO AND ALONG STOTT ST, TURN LEFT INTO AND ALOI AND DROP OFF ALONG R620 - TURN LEFT INTO AND ALONG LENA RD / HARRISON DR, TURN LEFT INTO AND ALONG UMDONI RD 7	
INTO AND ALONG ROBIN RD / STRELITZIA RD / JACARANDA RD, PROCEED INTO AND ALONG STOTT ST, TURN LEFT INTO AND ALOI AND DROP OFF ALONG R620 - TURN LEFT INTO AND ALONG LENA RD / HARRISON DR, TURN LEFT INTO AND ALONG UMDONI RD 7	
AND ALONG SEAWARD LN 57, KING HARON RD 5, R620, R102 — PICK UP AND DROP OFF NEXT TO PORT SHEPSTONE COUNTRY CL INTO AND ALONG ABINGDON ST — PICK UP AND DROP OFF NEXT TO SPAR SUPERMARKET AND ALONG ABINGDON ST - RETURN / INTO AND ALONG OLD DURBAN RD OR MGAZI AVENUE, PROCEED TO PARK RD OR TURN LEFT INTO AND ALONG MICHWOOD RD, ' AND ALONG MKHUHLWA RD / MDONI RD, TURN RIGHT INTO AND ALONG RETHMAN DR, R102 OR FROM RETHMAN DR, PROCEED A INTO AND ALONG COMMERCIAL RD, PROCEED AND TURN LEFT INTO AND ALONG R102 — PICK UP AND DROP OFF ALONG R102 R102, TURN RIGHT INTO AND ALONG AIKEN ST — PICK UP AND DROP OFF ALONG AIKEN ST — TURN RIGHT INTO AND ALONG SHC PICK UP AND DROP OFF ALONG AIKEN ST — PICK UP AND DROP OFF ALONG AIKEN ST — TURN RIGHT INTO AND ALONG ALBE PICK UP AND DROP OFF EN ROUTE TURN LEFT INTO AND ALONG MEMORIAL / REYNOLDT ST, TURN RIGHT INTO AND ALONG NELS RYDER ST INTO PORT SHEPSTONE TAXI RANK.	DNG R620 — PICK UP 7, TURN RIGHT INTO LUB — TURN LEFT AND TURN RIGHT TURN RIGHT INTO AND TURN RIGHT – PROCEED WITH OOTER'S HILL — ERSVILLE RD —
RETURN JOURNEY	
FROM PORT SHEPSTONE TAXI RANK RETURN TO GAMALAKHE TOWNSHIP GENERALLY ALONG THE FORWARD ROUTE IN REVERS	SE.
12.22 KZPRERC2741366/5 - 1.1 GAMALAKHE TO PORT SHEPSTONE	
ALTERNATE ROUTE 5	
FROM APPROVED TAXI RANK IN GAMALAKHE TOWNSHIP, FOLLOW ROUTE AS PER 1.1 ABOVE UP TO IZOTSHA, TURN RIGHT INTO / PROCEED WITH P55, TURN LEFT INTO AND ALONG R61, EXIT FREWAY AT MARBURG, TURN LEFT INTO AND ALONG R2, TURN LEF P196, TURN LEFT INTO AND ALONG PROTEA ST, CROSS P464, PROCEED INTO AND ALONG DAIRY ST, TURN RIGHT INTO AND ALON TURN LEFT INTO AND ALONG OCEAN VIEW TO RA ENGAR PRIMARY — PICK UP AND DROP OFF EN ROUTE — RETURN AND TURN I ALONG CRESCENT ST, CROSS P464, TURN LEFT INTO AND ALONG DEEP VALE RD / ANDREASON ST — PICK UP AND DROP OFF AL ST — TURN RIGHT INTO AND ALONG MEMORIAL ST / REYNOLDT ST / P196 / MANDELA EXTENSION AND RYDER ST INTO PORT SHE	FT INTO AND ALONG ING FRIESLAND DR, LEFT INTO AND LONG ANDREASON
RETURN JOURNEY	
RETURN TO GAMALAKHE TOWNSHIP GENERALLY ALONG THE FORWARD ROUTE IN REVERSE.	
12.23 KZPRERC2742493 - 1.4 GAMALAKHE TO MARGATE	
ALTERNATE ROUTE 1	
FORWARD JOURNEY	
FROM APPROVED TAXI RANK IN GAMALAKHE, FOLLOW ROUTE AS PER 1.4 ABOVE UP TO D916, TURN LEFT INTO AND ALONG D108 TURN LEFT INTO AND ALONG D916 — PICK UP AND DROP OFF AT GUGULETHU, SANGWENI, OKHALWENI, ENSANGWINI,EMQOLOM KWAMADLALA — TURN RIGHT INTO AND ALONG A2407, A2408, A2409, A2410 AND A2413, RETURN AND PROCEED INTO AND ALONG INTO AND ALONG L1025 — PICK UP AND DROP OFF EN ROUTE PROCEED AND TURN RIGHT INTO AND ALONG P55, R620 PICK UP AN ALONG R620, TURN LEFT INTO AND ALONG MARINE DR — TURN RIGHT INTO AND ALONG UPLANDS / ERASMUS ST— PICK UP AND TO PAVILLION AND MARGATE POLICE STATION — TURN RIGHT INTO AND ALONG R620, TURN LEFT INTO EMOYENI TAXI RANK OR A FROM APPROVED TAXI RANK IN GAMALAKHE, FOLLOW ROUTE AS PER 1.4 ABOVE UP TO P55 (SOUTH COAST MALL), TURN RIGHT BUCKINGHAM RD, TURN LEFT INTO AND ALONG MICTHEL/ GREY / QUEEN ST, TURN RIGHT INTO AND ALONG B020, TURN LEFT INTO LONG BEACH ST, TURN RIGHT INTO AND ALONG R620 — PICK UP AND DROP OFF ALONG R620 PROCEED WITH R620, TURN LEFT I RANK.	MBENI, AND G D916, TURN LEFT AND DROP OFF D DROP OFF NEXT ALTERNATIVELY T INTO AND ALONG LEFT INTO AND A
RETURN JOURNEY	
RETURN TO GAMALAKHE GENERALLY ALONG THE FORWARD ROUTE IN REVERSE.	

		transport Department: Transport Province of KwaZulu-Natal		GAZETTE LGKZNG46-2023-FEB REGION: ALL	
12.24	KZPRERC27424	93/2 - 1.4 GAMALAKHE TO MARGATE			
	ALTERNATE RO	UTE 3			
	FORWARD JOUF	RNEY			
	FROM APPROVED TAXI RANK IN GAMALAKHE, FOLLOW ROUTE AS PER ROUTE 1.4 ABOVE UP TO LAMALIA, TURN RIGHT INTO AND ALONG P200, TI LEFT INTO AND ALONG WINGATE AVE, TURN RIGHT INTO AND ALONG ALEXANDER AVE, TURN RIGHT INTO AND ALONG JELLICOE / TEDDER AVE – PICK UP AND DROP OFF EN ROUTE — TURN LEFT INTO AND ALONG PETER RD, TURN RIGHT INTO AND ALONG CHRISTOPHER RD, TURN RIGHT AND ALONG BONZAIER ST 20, TURN RIGHT INTO AND ALONG FREDERICK RD 79, 49, 26, TURN LEFT INTO AND ALONG VAN RIEBEECK ST 51, 94, TL LEFT INTO AND ALONG LOUIS BOTHA 8 TO LEONARD RD 53, TURN LEFT INTO AND ALONG SHEPSTONE AVE — PICK UP AND DROP OFF NEXT TO SEASLOPE, MARGATE SPORT'S SCHOOL — TURN LEFT INTO AND ALONG CHRISTOPHER RD, TURN RIGHT INTO AND ALONG O'RELLY RD, TURN LEFT INTO AND ALONG HARCOURT ST, TURN LEFT INTO AND ALONG KRUGER RD, TURN LEFT INTO AND ALONG BROWN'S RD, AND BACK TURN RIGHT INTO AND ALONG HARCOURT ST, TURN LEFT INTO AND ALONG KRUGER RD, TURN LEFT INTO AND ALONG BROWN'S RD, AND BACK TURN RIGHT INTO AND ALONG MARCOURT ST, TURN LEFT INTO AND ALONG KRUGER RD, TURN LEFT INTO AND ALONG BROWN'S RD, AND BACK TURN RIGHT INTO ALONG STEYNS RD, PROCEED TO MOURANTE RD, TURN RIGHT INTO AND ALONG HARCOURT ST, TURN RIGHT INTO AND ALONG O'REILLY RD, TL RIGHT INTO AND ALONG WARTSKI / LAWENSKI DR 63, TURN RIGHT INTO AND ALONG HARCOURT ST, TURN RIGHT INTO AND ALONG O'REILLY RD, TL RIGHT INTO AND ALONG TURNBULL RD — PICK UP AND DROP OFF EN ROUTE — CROSS R620 AND JOIN NATIONAL RD 197, 185 TO MARINE DR 197, 160, TURN LEFT INTO AND ALONG MARINE DR OR ALTERNATIVELY TURN LEFT INTO AND ALONG HOMESTEAD RD, TURN LEFT INTO AND ALONG ALONG AND LONG HARCOURT ST, 45, 5, TURN LEFT INTO AND ALONG AND ALONG AND SAUND SO'N ALET INTO AND ALONG AND ALONG ALONG ASTO 29, RIDGE RD 9, 1, TURN LEFT INTO AND ALONG CHURCHILL RD 60, TURN LEFT INTO AND ALONG HOMESTEAD RD, TURN LEFT INTO AND ALONG R620 — PICK UP AND DROP OFF NEXT TO PICK N PAY — TURN LEFT INTO EMOYENI TAXI RANK.				
	RETURN ROUTE				
12.25		MALAKHE GENERALLY ALONG THE FORWAR 93/3 - 1.4 GAMALAKHE TO MARGATE	D ROUTE IN REVERSE.		
12.25					
	ALTERNATE RO				
	FROM APPROVE INTO AND ALON PROCEED WITH LOCK, TURN LEI ONTO QUARRY	ED TAXI RANK IN GAMALAKHE, FOLLOW ROU IG P520, TURN RIGHT INTO AND ALONG D337 I MZOBE RD, TURN LEFT INTO AND ALONG D FT ONTO LINKS RD / TEDDER AVE, PROCEEL RD — PICK UP AND DROP OFF AT EXTENSIO	, PROCEED TO MZOBE RD — PICK UP AND 337 / P520, TURN RIGHT INTO AND ALONG F 0 AND TURN LEFT ONTO ALEXANDER AVE, N 8 — RETURN AND TURN LEFT INTO AND	P200, TURN LEFT INTO AND ALONG BOBBY TURN RIGHT ONTO WINGATE AVE, TURN LEFT ALONG SEASLOPE RD, TURN RIGHT ONTO	
	UPLANDS / ERA	SMUS RD — PICK UP AND DROP OFF NEXT T ROP OFF NEXT TO PICK N PAY — TURN LEFT	O PAVILLION AND MARGATE POLICE STAT	ID DROP OFF EN ROUTE — TURN RIGHT ONTO ION — TURN LEFT INTO AND ALONG R620 —	
		L I T 3 & 7, KWANOSITHA AND GAMALAKHE GEN			
12.26		93/4 - 1.4 GAMALAKHE TO MARGATE	ERALL FALONG THE FORWARD ROUTE IN	REVERSE.	
	ALTERNATE RO	UTE 5			
	FORWARD JOUR				
	FROM GAMALAKHE TAXI RANK, FOLLOW ROUTE AS PER 1.4 UP TO LAMALIA, TURN RIGHT ONTO AND ALONG P200, PICK UP AND DROP OFF NEZ LUSTRE PLATING, EZINSIMBINI, AND CHRISTIAN COLLEGE TURN LEFT INTO AND ALONG PIONEER RD / TOMLEY RD / KEMBLE RD, PROCEED TO PIONEER RD, TURN LEFT INTO AND ALONG JULIA RD, TURR NIGHT INTO AND ALONG CHARLES ADAMS RD, TURN LEFT INTO AND ALONG JOHN CRANE RD, TURN LEFT INTO AND ALONG CAPTAIN DAVIES RD, TURN RIGHT INTO AND ALONG HALSTERD RD, TURN LEFT INTO AND ALONG GONG SETTLERS RD, RETURN TO CAPTAIN DAVIES RD, TURN RIGHT INTO AND ALONG JOHN CAVE RD — PICK UP AND DROP OFF EN ROUTE — PROC TO CHIDDINGSTONE RD, RETURN TO PIONEER RD, TURN LEFT INTO AND ALONG P35 - PICK UP AND DROP OFF EN ROUTE - PROCEED AND TUR RIGHT INTO AND ALONG P200, TURN LEFT INTO AND ALONG R620 / MARINE DR. PROCEED TO MARGATE TAXI RANK.				
	RETURN JOURN	ΙΕΥ			
		MALAKHE GENERALLY ALONG THE FORWAR	D ROUTE IN REVERSE.		
12.27	KZPRERC27425	91 - 1.2 GAMALAKHE TO PORT SHEPSTONE			
	FORWARD JOUF	RNEY			
	ROUTE PROCEE AND ALONG QU AND DROP OFF FREEWAY AT M. TURN RIGHT INT ALONG WINGAT AND DROP OFF MIDDLE SCHOO WARTSKI DR — OFF NEXT TO M. OFF NEXT TO S. — PROCEED WI AND DROP OFF	ED TO MZOBE RD, TURN LEFT INTO AND ALO ARRY RD (EXTENSION 8) — PICK UP AND DF EN ROUTE — RETURN AND PROCEED WITH ARBURG, TURN LEFT INTO AND ALONG N2, F TO PORT SHEPSTONE TAXI RANK OR ALTERI E AVENUE, TURN LEFT INTO AND ALONG ALI EN ROUTE — TURN LEFT INTO AND ALONG ALI L — TURN LEFT INTO AND ALONG IOUIS BO' PICK UP AND DROP OFF NEXT TO SEASIOPE ARGATE POLICE STATION AND PAVILLION — I RIGHT INTO AND ALONG R620 — PICK UP AI OUTH COAST TOYOTA — RETURN AND TURN TH P55, TURN LEFT INTO AND ALONG R620 — NEXT TO PICK N PAY — TURN LEFT INTO AN	NG D337, P520, P200, TURN RIGHT INTO AN KOP OFF EN ROUTE — RETURN AND TURN QUARRY RD, TURN LEFT INTO AND ALONG 196 — PICK UP AND DROP OFF ALONG P13 vATIVELY FOLLOW ROUTE AS PER 1.2 ABG EXANDER AVENUE, TURN RIGHT INTO AND ROOSEVELDT ST / CHRISTOPHER ST / LION THA AVENUE, TURN RIGHT INTO AND ALONG MARGATE HOSPITAL, CHECKERS — PRO TURN LEFT INTO AND ALONG UPLANDS RI ND DROP OFF ALONG R620 — TURN LEFT I 1 RIGHT INTO AND ALONG P55 — PICK UP A – PICK UP AND DROP OFF ALONG R620 — T	IG WARTSKI / LAWENSKI DR. PROCEED WITH CEED TO ERASMUS ST — PICK UP AND DROP O, MARINE DR— PICK UP AND DROP OFF EN INTO AND ALONG P55 — PICK UP AND DROP AND DROP OFF NEXT TO SOUTH COAST MALL TURN RIGHT INTO AND ALONG R102 — PICK UP	

		transport Department: Transport Province of KwaZulu-Natal	GAZETTE LGKZNG46-2023-FEB REGION: ALL
12.28	KZPRERC27427	38 - 1.3 GAMALAKHE TO PORT SHEPSTO	F
12.20	FORWARD JOUR		-
	FROM APPROVE PROCEED TO D AVENUE / QUAR JOIN R61, EXIT f GAMALAKHE, FC ALONG ALEXAN AVENUE — TURI / WARTSKID R— DROP OFF NEX: SHOPRITE, PRIC DR — TURN RIG DR — TURN SHEPS WITH RYDER ST	ED TAXI RANK IN GAMALAKHE, TURN LEF 2125 WHICH BECOMES P482, PROCEED 1 RRY RD — PICK UP AND DROP OFF AT EX FREEWAY AT MARBURG, TURN LEFT INTO TO AND ALONG SLIPWAY RD TURN RIGH DLLOW ROUTE AS PER 1.3 ABOVE UP TO DER AVENUE, TURN RIGHT INTO AND AL N RIGHT INTO AND ALONG LINKS RD, TUF PICK UP AND DROP OFF AT SEASLOP . PICK UP AND DROP OFF AT SEASLOP . TO MARGATE POLICE STATION / PAVILI CE AND PRIDE — TURN LEFT INTO AND A HT INTO AND ALONG R620, PROCEED W BIRD PARK, UVONGO, ST MICHAEL - ON- RN LEFT ONTO ROUND ABOUT, PROCEED URN LEFT ONTO ROUND ABOUT, PROCEED URN LEFT ONTO ROUND ABOUT, PROCEED URN LEFT ONTO ROUND ABOUT, PROCEED G BAZLEY ST — PICK UP AND DROP OFF ICK UP AND DROP OFF ALONG BAZLEY S TONE ST. TURN LEFT INTO AND ALONG R ² INTO PORT SHEPSTONE TAXI RANK.	TINTO AND ALONG RAY NKONYENI ROAD, PROCEED TO TRAFFIC CIRCLE, YIELD LEFT, O LAMALIA, TURN RIGHT INTO AND ALONG P200, TURN LEFT INTO AND ALONG WINGATE PENSION 8 — RETURN AND TURN LEFT INTO AND ALONG WINGATE AVENUE / SEASLOPE RD, AND ALONG N2, TURN RIGHT INTO AND ALONG P196 — PICK UP AND DROP OFF EN ROUTE I INTO PORT SHEPSTONE TAXI RANK OR ALTERNATIVELY FROM APPROVED TAXI RANK IN 204RRY RD, TURN RIGHT INTO AND ALONG WINGATE AVENUE, TURN LEFT INTO AND MOB JELLICOE / TEDDER AVENUE — PICK UP AND DROP OFF ALONG JELLICOE / TEDDER N LEFT INTO AND ALONG BOBBY LOCK, LOUIS BOTHA AVENUE, TURN LEFT INTO AND NOM JELLICOE / TEDDER AVENUE — PICK UP AND DROP OFF ALONG JELLICOE / TEDDER N LEFT INTO AND ALONG BOBBY LOCK, LOUIS BOTHA AVENUE, TURN RIGHT INTO LAWENSKI MARGATE HOSPITAL / CHECKERS — PROCEED INTO AND ALONG ERASMUS RD PICK UP AND N — TURN LEFT INTO AND ALONG UPLANDS RD — PICK UP AND DROP OFF ALONG MARINE TH R620 PICK UP AND DROP OFF ALONG R620 IE CROSSROADS, SPAR SUPERMARKET, - SEA, ABRIE SPIES, ESKOM, SHELLY BEACH, PROCEED WITH R620, TURN LEFT INTO AND TO SOUTH COAST TOYOTA — PICK UP AND DROP OFF NEXT TO SOUTH COAST TOYOTA — RIGHT INTO AND ALONG P55 — PICK UP AND DROP OFF NEXT TO SOUTH COAST TOYOTA — PICK UP AND DROP OFF ALONG R620 — TURN RIGHT INTO AND ALONG R102, TURN LEFT INTO AND ALONG P55 — PICK UP AND DROP OFF NEXT TO SOUTH COAST TOYOTA — PICK UP AND DROP OFF ALONG R620 — TURN RIGHT INTO AND ALONG R102, TURN LEFT INTO AND ALONG P55 — PICK UP AND DROP OFF NEXT TO SOUTH COAST TOYOTA — PICK UP AND DROP OFF ALONG R620 — TURN RIGHT INTO AND ALONG R102, TURN LEFT INTO AND ALONG P55 — PICK UP AND DROP OFF NEXT TO SOUTH COAST TOYOTA — PICK UP AND DROP OFF ALONG R620 — TURN RIGHT INTO AND ALONG R102, TURN LEFT INTO AND ALONG CONNOR / MC ARTHUR ST, TURN RIGHT INTO AND ALONG / DER ST— PICK UP AND DROP OFF NEXT TO SHOPRITE AND TOTAL GARAGE PROCEED
12.29	KZPRERC27428	36 - 1.4 GAMALAKHE TO MARGATE	
	UP AND DROP C INTO AND ALON ALONG MARINE	ED TAXI RANK IN GAMALAKHE TURN RIG OFF EN ROUTE — RETURN AND LEFT INT IG D202, TURN RIGHT INTO AND ALONG F DR— PICK UP AND DROP OFF EN ROUT MARGATE POLICE STATION — -PICK UP /	T INTO AND ALONG RAY NKONYENI RD, L1025 — PICK) AND ALONG D2125, TURN LEFT INTO AND ALONG D2125, PROCEED TO P482, PROCEED 620, PROCEED WITH R620 — PICK UP AND DROP OFF ALONG R620 —TURN LEFT INTO AND — TURN RIGHT INTO AND ALONG UPLANDS / ERASMUS ST PICK UP AND DROP OFF NEXT ND DROP OFF NEXT TO PICK N PAY - TURN LEFT INTO AND ALONG R620 INTO MARGATE
	RETURN TO GAI	MALAKHE TOWNSHIP GENERALLY ALONG	THE FORWARD ROUTE IN REVERSE.
12.30	KZPRERC27429	34 - 1.8 GAMALAKHE TO MARGATE BY WA	Y OF PORT SHEPSTONE
	P200 — PICK UP ONTO MARINE L P196/ MAIN HAR ONTO RYDER S BAZLEY ST - PIC PICK UP & DROI OPPOSITE ZEBF RIGHT ONTO P5 MOTORS ETC - 1 & DROP OFF AT ENKONGWENI, - RD, PROCEED C TO ALEX&ER RL COMMUTERS AT AVE 10 — PICK FLAMBOYANT ON TURN RIGHT ON	ED TAXI RANK IN GAMALAKHE TOWNSHIF * A DROP OFF AT IZOTSHA, EMNQAMULE DR TO PORT SHEPSTONE) SKOGHEIM - T DING RD/ NELSON M&LA DR - PICK UP & TREET, TURN RIGHT ONTO DENNIS SHEF KY UP & DROP OFF OPPOSITE OGWINI W, OFF OPPOSITE BATTERY CENTRE - RE' RA, UGU REGIONAL OFFICE, NASH SERVI (5, TURN LEFT ONTO ROUND - ABOUT, PF PICK UP & DROP OFF OPPOSITE SOUTH I MALL PICK UP & DROP OFF ZONE - PICK IV SHELLY BEACH, OPPOSITE ESKOM, SUF - TURN LEFT ONTO MARINE DR PICK UP & SHELLY BEACH, OPPOSITE ESKOM, SUF - TURN LEFT ONTO MARINE DR PICK UP & NTOR WARTSKI/ LAWENSKI DR, TURN LEFT INGHT ONTO WINGATE AVE/ SEA T KWAMASINENGE SETTLEMENT - RETUY UP & DROP OFF COMMUTERS EN ROUTE VE 3, WATTLE RD, FIR AVE, TURN RIGHT	, TURN LEFT ONTO D916, TURN LEFT ONTO D2125 WHICH BECOMES P482, TURN LEFT ONTO WENI (OR ALTERNATIVELY TURN RIGHT ONTO D440 TO CRESTON COLLEGE, TURN LEFT INR RIGHT ONTO N2 AT MARBURG - PICK UP & DROP OFF AT MARBURG - TURN LEFT ONTO DROP OFF OPPOSITE BATES, MARBURG CLINIC, BP GARAGE, TAJ HOTEL - TURN RIGHT STONE/ MITCHELL DR, TURN LEFT ONTO ARTHUR ST/ CONNOR ST, TURN RIGHT ONTO TER SUPPLY, HIBISCUS & PORT SHEPSTONE HOSPITAL, TURN LEFT ONTO COLLEY ST - URN TO BAZLEY ST, TURN RIGHT ONTO R102, TURN LEFT ONTO R620 - PICK UP & DROP OFF CE STATION, MAC DONALD FARM, DAWN VIEW, BEACH TERMINUS, MYOLA, DR INN - TURN OCEED TO SOUTH COAST TOYOTA, BMW, HINO, PG GLASS, SIGNL &, MIDAS, GENERAL COAST TOYOTA - RETURN TO ROUND - ABOUT, TURN RIGHT ONTO P55 - TURN LEFT ONTO P & DROP OFF - RETURN & TURN LEFT ONTO P55, TURN RIGHT ONTO MARINE DR - PICK UP F BAY, ST MICHAEL'S ON SEA, SPAR SUPERMARKET, UVONGO BIRD PARK, MANABA, DROP OFF IN MARGATE TOWN TURN RIGHT ONTO UPL&S RD, TURN RIGHT ONTO ESASMUS 1 ONTO ROOSEVELDT ST, TURN RIGHT ONTO JELLICOZ' TEDDER ST, PROCEED STRAIGHT SLOPE RD, TURN LEFT ONTO EXTENSION 8/ QUARRY RD - PICK UP & DROP OFF N TO WINGATE AVE, CROSS WINGATE AVE ONTO BAUHANIA AVE 45, TURN LEFT ONTO FIR — TURN LEFT ONTO BAUHANIA AVE 15, TURN LEFT ONTO ALEX&ER RD, NTO PETER ST, CHRISTOPHER ST/ PAUL RD AT TONTO AZALEA ST 9, 93, LEFT ONTO DNTO BAUHANIA AVE, TURN LEFT ONTO WINGATE AVENUE, TURN LEFT ONTO ALEX&ER RD, NTO PETER ST/ CHRISTOPHER ST/ PAUL RD/ ARTHUR ST/ LIONEL ST OR VAN RIEBEEK ST - DOL TURN LEFT ONTO LOUIS BOTHA AV
12.31	KZPRERC27430	32 - 1.6 GAMALAKHE TO PORT SHEPSTON	E
	FORWARD JOUR	RNEY	
	FROM MARGATI RIGHT ONTO UF WARTSKI DRIVE AVE, TURN LEFT LEFT INTO & ALL QUARRY RD, TL AVE TURN RIGH ALONG TEDDEF SEASLOPES, M DR TURN RIGHT DROP NEXT TO CONNOR ST, TL SHEPSTONE JU	E, MARGATE - GAMALAKHE TAXI ASSOCI. PL&S / ERASMUS RD - PICK UP COMMUTE : - PICK UP & DROP OFF NEXT TO PICK N I INTO & ALONG ALEXXER AVE - PICK UP ONG QUARRY RD, PROCEED TO EXT 8 PI IRN RIGHT INTO & ALONG WINGATE AVE. IT INTO & ALONG LOUIS BOTHA AVE. TUF AVE, TURN RIGHT INTO & ALONG ROOS ARGATE HOSPITAL, SHOPRITE, PROCEEL INTO & ALONG RE20 - PICK UP & DROP (PORT SHEPSTO& HIGH SCHOOL, PORT IRN LEFT INTO & ALONG REYNOLDT ST. INTOR / SENIOR PRIMARY / SUID NATAL HI	GAMALAKHE TAXIS PROCEED TO MARGATE USING ANY APPROVED ROUTE TO MARGATE & TION'S TAXIS, PICK UP PASSENGERS FROM MARGATE TOWN USING MARINE DR, TURN RS OPPOSITE PRICE & PRIDE, SHOPRITE, MARGATE POLICE STATION, PROCEED TO AY, - TURN LEFT ONTO ROOSEVELDT ST, TURN RIGHT INTO & ALONG TEDDER/ JELLICOE & DROP OFF EN ROUTE - TURN RIGHT INTO & ALONG SEASLOPES / WINGATE AVE, TURN XCUP & DROP OFF BEYOND / AT OR NEAR THE TESTING GROUND, RETURR STILL USING TURN LEFT INTO & ALONG ALEX&ER AVE, TURN RIGHT INTO & ALONG JELLICOE / TEDDER N RIGHT INTO & ALONG DOBBY LOCK, TURN RIGHT ONTO LINKS RD, TURN LEFT INTO & VELDT ST, PROCEED INTO & ALONG WARTSKI DR PICK UP & DROP OFF NEXT TO TO ERASMUS ST, TURN LEFT INTO & ALONG UPL&S RD TURN LEFT INTO & ALONG MARINE FF ALONG R620 TURN RIGHT ONTO R102, TURN LEFT INTO & ALONG MARINE FF ALONG R620 TURN RIGHT ONTO R102, TURN LEFT INTO & ALONG BORDY LOV SHEPSTONE / HIBISCUS HOSPITAL, UGU WATER SUPPLY - TURN RIGHT INTO & ALONG URN LEFT INTO & ALONG DENNIS SHEPSTONE ST PICK UP & DROP OFF OPPOSITE PORT GH SCHOOL RETURN TO DENNIS SHEPSTONE ST. TURN LEFT INTO & ALONG RYDER ST, A DR, TURN RIGHT INTO PORT SHEPSTONE TAXI RANK.

	transport		GAZETTE		
2	Department:		LGKZNG46-2023-FEB		
	Transport		REGION: ALL		
	Province of KwaZulu-Natal		REGION. ALL		
1)	Application Number: APP0150714	2)	Gazette Number: LGKZNG46-2023-FEB		
3)	Applicant: TC MADLALA ID NO. 4601100591081 Association: BAMBANANI TAXI ASSOCIATION(KZN)	4)	Applicant Address: P.O BOX 2414 MARGATE 4275		
5)	Existing Licence Holder: NOT APPLICABLE ID NO. NOT APPLICABLE	6)	Existing Licence Holder Address: NOT APPLICABLE		
7)	Type of application: NEW OPERATING LICENCE	8)	Operating Licence Number: NOTAVAILABLE		
9)	Vehicle Type: MINIBUS	10)	1 X 15 (SEATED) + 0 (STANDING)		
11)	Region: UGU-OGWINI				
12.1	STORE D1095 GRAVEL XOLO SERVICE GRAVEL ROAD PROCEE	REA, PORT EDWARD / I GRAVEL ROAD -PEN ED ALONG TOWARDS (A TAXI RANK, TURN F	DUKA MANZAMHLOPHE GRAVEL ROAD PROCEED PASS JABULANI		
12.2	2206EO2206EZ00194263 - GCILIMA TO MARGATE GCILIMA TAXI	RANK.			
	FROM GCILIMA R-D MARGATE, SERVICE TURN LEFT NKAMPINI D203- BHOKODISA, STOP AT MHLABULUNGILE SCHOOL, THANI TURN LEFT R61 TOWARDS MARGATE, TURN LEFT AT RAMSGA INTO EMOYENI TAXI RANK, RETURN SAME BACK TO GCILIMA.	DOKUHLE STORE/SH/			
12.3	2206EO2206EZ00194265 - 8.GCILIMA ROUTE TO MARGATE.				
	FROM GCILIMA TAXI RANK, GCILIMA ROAD, MARGATE SERVICE STOPPING ZONE TURN RIGHT D203 BHOKODISA, STOP AT MHI PROCEED ALONG D203, TURN LEFT AT R61 TOWARDS MARGA INTO EMOYENI TAXI RANK, AND RETURN OPPOSITE ROUTE BA	LABULUNGILE SCHOO TE, TURN LEFT AT RA			
12.4	2206EV2206EZ00055166 - GCILIMA TO MARGATE				
	GCILIMA TAXI RANK, GCILIMA ROAD, MARGATE, SERVICE - TURN LEFT NKAMPINI - MBAMBI HIGH SCHOOL PICK UP AND DROP OFF, MQADI STOPPING ZONE, TURN RIGHT D203 - BHODISA, STOP AT MHLABULUNGILE SCHOOL, THANDOKUHLE / SHAKA STORE DROP OFF AND PICK UP PROCEED ALONG D203, TURN LEFT R61 TOWARDS MARGATE, TURN LEFT AT RAMSGATE TURN OFF, TURN RIGHT AT ALFORD AVENUE, TURN LEFT IN MARINE DRIVE, TURN RIGHT INTO EMOYENI TAXI RANK, RETURN OPPOSITE ROUTE BACK.				
12.5	2206EZ2100CY00055167 - GCILIMA TO MARGATE TAXI RANK FROM MARGATE TAXI RANK TURN LEFT IN R61 MARINE DRIVE PROCEED ON THE R61 TOWARDS RAMSGATE, USE OLD RAMSGATE ROAD - ROAD AT SOUTHBROOM, TURN RIGHT INTO BUSHY VALE NO.1 PROCEED ON GRAVEL ROAD COME OUT AT BUSHY VALE NO.3 D337 - MARINA BEACH, PICK UP AT GCILIMA PHATHWA HIGH SCHOOL, TURN ON THE R102MARINA BEACH, PICK AND DROP OFF ZONE AT SOUTHBROOM, TURN LEFT ON THE R102 TO RAMSGATE, TAXE RAMSGATE TURN OFF ON TOLL ROAD, TURN RIGHT AT ALFORD AVENUE, TURN LEFT IN R61 MARINE DRIVE TURN RIGHT INTO EMOYENI TAXI RANK.				
12.6	2206FG21008S10055171 - PORT EDWARD TO PORT SHEPSTON	E			
	FROM TAXI RANK TURN RIGHT IN MARINE DRIVE - R61, PROCEED WITH MARINE DRIVE TOWARDS SHELLEY BEACH, MANABA PICK UP ON MARINE DRIVE - GOLDEN MOON, DROP OFF IN MARINE DRIVE - UVONGO BUS STOP UVONGO - MARINE DRIVE PICK UP AND DROP OFF AT ST. MICHAEL-ON- SEA PROCEED MARINE DRIVE R61 TOWARDS SHELLY BEACH, STOP AT ABRIE SPIES MARINE DRIVE AT PICK UP AND DROP OFF AT ST. MICHAEL-ON- SMITH MARINE DRIVE, STOP AND PICK UP IN MARINE DRIVE (OLD DRIVE-IN), PROCEED WITH MARINE DRIVE-PICK UP AND DROP OFF AT OLD MCDONALDS FARM, STOP AND DROP OFF AT PORT SHEPSTONE TECHNIKON PROCEED WITH THE R61 - TURN RIGHT AT QUARRY ROAD INTERSECTION, TURN LEFT IN BAZELY ROAD, TURN LEFT IN CONNER STREET, TURN RIGHT IN MCARTHUR STREET, TURN RIGHT IN DENNIS SHEPSTONE, TURN LEFT IN BAZELY ROAD, SULSON MANDELA DRIVE INTO PORT SHEPSTONE TAXI RANK SAME ROUTE BACK.				
12.7	2206FG22067A00194261 - PORT EDWARD TO PORT SHEPSTON	E			
	FROM PORT EDWARD TAXI RANK TURN RIGHT TO THE ROBOT, AT THE ROBOT TURN LEFT TO R61 AND PROCEED WITH R61 TOWARDS MUNSTER PICK UP AND DROP OFF AT MUNSTER, PROCEED TO TRAFALGAR PICK UP AND DROP OFF AND PROCEED TOWARDS SAN LAMEER PICK UP AND DROP OFF MARINA BEACH PROCEED TOWARDS SOUTHBROOM BUS STOP PICK UP AND DROP. PROCEED TOWARDS SAN LAMEER PICK UP AND ALFORD ROAD AND TURN RIGHT WITH ALFORD TO R620, PROCEED WITH R620 MARINE DRIVE TO MANABA PICK UP AND DROP OFF AT MANABA BUS STOP, PROCEED WITH MARINE DRIVE UVONGO PICK UP AND DROP OFF UVONGO BUS STOP, PROCEED TO ST MICHAELS PICK UP AND DROP OFF AT ST MICHAELS, PROCEED TO SHELLY BEACH STOP AT ABRI SPIES PICK UP AND DROP OFF, PROCEED WITH MARINE DRIVE TOWARDS MC DONALDS FARM STOP AND DROP OFF PORT SHEPSTONE TECHNIKON PROCEED WITH R61 TURN RIGHT AT QUARRY ROAD INTERSECTION TURN LEFT IN BAZLEY ROAD TURN LEFT INTO CORNNER ROAD TURN RIGHT IN MC ARTHUR STREET TURN RIGHT IN DENNIS SHEPSTONE TURN LEFT IN RYDER STREET ACROSS NELSON MANDELA INTO PORT SHEPSTONE TAXI RANK SAME ROUTE BACK TO PORT EDWARD.(CHANGE OF STARTING POINT) AS PER THE DECISION OF THE BOARD.				
12.8	2206FG2206EZ00055162 - MARGATE TO PORT EDWARD				
	FROM MARGATE TAXI RANK TURN LEFT TO MARINE DRIVE,PIC ROAD,PROCEED WITH TOLL THROUGH SOUTHBHROOM,PICK L EDWARD,PICK UP AND DROPOFF AT SAN LAMEER,PROCEED O THE R620 TOWARDS MUNSTER,PICK UP AND DROP OFF AT ML OFF,PROCEED R620 TOWARDS PORT EDWARDS SAME ROUTE	UP AND DROP OFF SC ON THE R620 TOWARI JNSTER,PROCEED ON	OUTHBROOM,PROCEED ALONG R620 TOWARDS PORT DS TRAFALGAR,PICK AND DROP OFF AT TRAFALGAR PROCEED ON		
12.9	2206FG2206FK00055163 - 2. PORT EDWARD /IZINGOLWENI/BRA	EMER/MARGATE ROL	JTE.		
	FROM BRAEMAR ROAD, IZINGOLWENI, PORT EDWARD, TURN I IZINGOLWENI, TURN RIGHT - GRAVEL ROAD BRAEMAR/ NZIMAI ROAD- ENKOMENI TOWARDS NZIMANDE, PROCEED ALONG PA PROCEED TO BAMBULA TAXI RANK TONGAAT ROAD TOWARDS ROAD TURN RIGHT TOWARDS PORT EDWARD TAXI RANK SAM	NDE ROAD, ENKONEN ASS ENTABENI SCHOO S PORT EDWARD PRO	II STORE-DROP OFF AND PICK UP, PROCEED ALONG GRAVEL DL, PROCEED SOMBISI STORE, TURN LEFT D861 TO WOZA		
12.10	FROM PORT EDWARD TAXI RANK TURN RIGHT INTO MAIN ROA BEACH, TURN LEFT TOWARDS IZINGOLWENI, NZIMAKWE ROAI	D - TAR ROAD PROCE STORE, PICK UP AND	ED TO THE OLD MUNSTER ROAD – MUNSTER SHOPPING CENTRE, DROP OFF AT GATE STORE, TONGASI ROAD D1097, TURN RIGHT		

		transport Department: Transport Province of KwaZulu-Natal	GAZETTE LGKZNG46-2023-FEB REGION: ALL	
12.11	FROM MANKUTS PICK AND DROF STOP - STOP OF	OFF,MTHOMBOTHI SCHOOL STOPPING ZONE FF AND PICK UP - DIP TANK, TURN OFF TO SEF	91, STOP MONDE HIGH SCHOOL PROCEED ALONG D1091 GRAVEL ROAD, DLAMINI STOP PROCEED ALONG TO LUDIMOLA CLINIC – PICK AND DROP OFF ZONE, LAMONG BIG VICE ROAD NQMWEMABALA, TURN RIGHT TOWARDS SUNDUZA ROAD PROCEED IT SUNDUZA TAXI RANK USE THE SAME ROUTE BACK TO MARGATE TAXI RANK AND	
12.12	2206FG220BGG00194259 - PORT EDWARD TO WOZA / NZIMAKWE ROUTE. FROM PORT EDWARD TAXI RANK TURN RIGHT INTO MAIN ROAD ROBOT, PROCEED R61 TOLL TOWARDS MARGATE, PROCEED R61 PALM BEACH, TURN LEFT TOWARDS IZINGOLWENI. NZIMAKWE ROADTARR ROAD, PROCEED TO MUNSTER ROAD ?MUNSTER SHOPPING CENTRE, TURN RIGHT INTO IZINGOLWENI GRAVEL ROAD PASS JERICHO STORE PICK UP AND DROP OFF AT GATE STORE, THONGASI ROAD D1097, TURN RIGHT D0861- WOZA ROAD. PROCEED STRAIGHT ALONG WOZA ROADD. TURN LEFT TO PORT EDWARD TAXI RANK.			
12.13	2206FG220BGG00194260 - PORT EDWARD - XOLO/ GCILIMA ROUTE FROM PORT EDWARD / XOLO/ GCILIMA ROUTEPORT EDWARD TAXI RANK TOWARDS XOLO ROUTE TRIBAL AREA, PORT EDWARD/ IZINGOLWENI TARR ROAD, TURN RIGHT PENDUKA TOWARDS GCILIMA AND MARGATE TAXI RANK, PROCEED WITH GRAVEL ROAD PENDUKA MANZAMHLOPHE GRAVEL ROAD, PROCEED PASS JABULANI STORE D1095 GRAVEL XOLO SERVICE GRAVEL ROAD, PROCEED ALONG TOWARDS GCILIMA, KWA MKHIZE STORE ? DROP OFF AND PICK UP, TURN LEFT TO D1095 UNKOTHANENI, TURN AROUND AT NKOTHANENI/THUTHUKA TAXI RANK, TURN RIGHT OKHUSHWINI GRAVEL ROAD. THOKOTHE ROAD SERVICE DELIHLAZO TAXI RANK, TURN AROUND SAME BACK.			
12.14	FROM PORT ED PICK UP AND DE DROP OFF MAR	ROP OFF AT MUNSTER, PROCEED TO TRAFALO INA BEACH PROCEED TOWARDS SOUTHBROO	, AT THE ROBOT TURN LEFT TO R61 AND PROCEED WITH R61 TOWARDS MUNSTER SAR PICK UP AND DROP OFF AND PROCEED TOWARDS SAN LAMEER PICK UP AND M BUS STOP PICK UP AND DROP OFF, PROCEED STRAIGHT WITH R61, TURN LEFT TO CEED WITH R620 TO EMOYENI TAXI RANK, SAME ROUTE BACK TO THE RANK.	
12.15	STARTING POIN IZINGOLWENI, T ROAD – ENKON PROCEED TO B	URN RIGHT- GRAVEL ROAD BREAMER /NZIMA ENI TOWARDS NZIMAKWE, PROCEED ALONG,	WARD TURN LEFT INTO BREAMER ROAD. PROCEED ALONG BREAMER ROAD TOWARDS (WE ROAD, ENKONENI STORE- DROP OFF AND PICK UP, PROCEED ALONG GRAVEL PASS ENTABENI SCHOOL, PROCEED SOMPISI STORE, TURN LEFT D861 TO WOZA, RDS PORT EDWARD, PROCEED PASS THONGASI SCHOOL, THONGASI TAXI RANK,	
12.16	FROM WOZA NK ALONG D0861 T RIGHT INTO R61	URN LEFT P69 DROP OFF KWAMHAMBULA, TU	X ANĎ DROP OFF KWANDELU, PROCEED TO MSINSINI PICK AND DROP OFF, PROCEED RN RIGHT D1097, PROCEED ALONG PICK AND DROP AT THONGATHI BUS STOP, TURN THEN PROCEED TO PORT EDWARD AT THE ROBOT TURN RIGHT TO IZINGOLWENI AND	

		transport Department: Transport Province of KwaZulu-Natal		GAZETTE LGKZNG46-2023-FEB REGION: ALL
1)	Application Nun	nber: APP0150717	2)	Gazette Number: LGKZNG46-2023-FEB
3)	Applicant: KR P ID NO. 83022257 Association: TU		4)	Applicant Address: P.O BOX 1306 TUGELA FERRY 3010
5)	Existing Licence ID NO. NOT APP	• Holder: NOT APPLICABLE 'LICABLE	6)	Existing Licence Holder Address: NOT APPLICABLE
7)	Type of applicat	ion: NEW OPERATING LICENCE	8)	Operating Licence Number: NOTAVAILABLE
9)	Vehicle Type: M	INIBUS	10)	1 X 15 (SEATED) + 0 (STANDING)
11)	Region: UMZINY	ΆΤΗΙ		
12.1	MBANGWENI, OF WITH RETIEF, TU	PHATE, OPHATE, THEN TURN LEFT WITH P73 TO R	74, THEN TURN RI	-KOPI, THEN KWAKOPI TURN RIGHT WITH P128 PASS GHT WITH R74 STRAIGHT TO RETIEF STREET, THEN TURN LEFT IREET TO WEENEN TAXI RANK DROP OFF AND RETURN BACK
12.2	STATION, CARR		ROBOTS, TURN LI	R33 PASS CWAKA, PASS POMEROY, PASS HELPMEKAAR POLICE EFT INTO WILSON STREET, TURN WITH VICTORIA STREET, THEN TH PASSENGERS USING THE SAME ROUTE.
12.3				R33, TURN RIGHT INTO P1272 PASS SIVIVANENI PICK AND DROP, II DROP OFF AND PICK UP AND RETURN USING THE SAME ROUTE
12.4				OSPITAL, PASS NGIDI PICK UP AND DROP OFF PASS CWAKA THEN ENI AND RETURN WITH THE PASSENGERS USING THE SAME
12.5	FROM APPROVE	1052777 - TUGELA FERRY TO PIETERMARITZBURG ED TAXI RANK IN TUGELA FERRY INTO R33 PASS G IURG TAXI RANK, RETURN ALONG FORWARD ROU		NEW HANOVER INTO OLD GREYTOWN ROAD INTO
12.6	FROM APPROVE			STLE PASS VOLKSRUST, STANDERTON PASS BALFOUR INTO ND RETURN ALONG THE FORWARD ROUTE IN RESERVE.
12.7		0052780 - TUGELA FERRY TO GREYTOWN ED TAXI RANK IN TUGELA FERRY INTO R33 ROADS,	PASS KEATES DF	RIFT - INTO GREYTOWN TAXI RANK RETURN ALONG THE SAME
12.8		0052781 - TUGELA FERRY TO POMEROY ED TAXI RANK IN TUGELA FERRY INTO R33 AND PR	OCEED TO POME	ROY TAXI RANK, RETURN ALONG THE SAME ROUTE.
12.9	FROM APPROVE			NEW HANOVER INTO OLD GREYTOWN ROAD INTO N3 DROP OFF ND LOAD PASSENGERS, RETURN ALONG THE FORWARD ROUTE

		transport		GAZETTE		
- S.		Department: Transport		LGKZNG46-2023-FEB		
4		Province of KwaZulu-Natal		REGION: ALL		
1)	Application Nur	nber: APP0150719	2)	Gazette Number: LGKZNG46-2023-FEB		
3)	Applicant: ZV T ID NO. 60101012		4)	Applicant Address: P.O BOX 300		
		MBANANI TAXI ASSOCIATION(KZN)		RAMSGATE		
5)	Existing Licenc ID NO. NOT APF	e Holder: NOT APPLICABLE PLICABLE	6)	4285 Existing Licence Holder Address: NOT APPLICABLE		
7)	Type of applicat	tion: NEW OPERATING LICENCE	8)	Operating Licence Number: NOTAVAILABLE		
9)	Vehicle Type: M		10)	1 X 15 (SEATED) + 0 (STANDING)		
11)	Region: UGU-O					
12.1	PORT EDWARD GCILIMA AND TO STORE D1095 G LEFT TO D1092	OWARDS MARGATE TAXI RANK PROCEED WITH G RAVEL XOLO SERVICE GRAVEL ROAD PROCEED	A, PORT EDWARD / RAVEL ROAD -PEN ALONG TOWARDS TAXI RANK, TURN F	IZINGOLWENI TAR ROAD, TURN RIGHT PENDUKA TOWARDS DUKA MANZAMHLOPHE GRAVEL ROAD PROCEED PASS JABULANI GDILIMA, KWAMKHIZA STORE - DROP OFF AND PICK UP TURN RIGHT - OKHUSHWINI GRAVEL ROAD - THOKOTHE ROAD - SERVICE		
12.2	2206EO2206EZ0	0194263 - GCILIMA TO MARGATE GCILIMA TAXI RA	ANK.			
	D203- BHOKODI TURN LEFT R61	SA, STOP AT MHLABULUNGILE SCHOOL, THANDO	KUHLE STORE/SHA	DL PICK UP DROP OFF MQADI STOPPING ZONE, TURN RIGHT KA STORE DROP OFF AND PICK UP, PROCEED ALONG D203, RIGHT AT ALFORD AVENUE, TURN LEFT IN MARINE DRIVE, TURN		
12.3	2206EO2206EZ0	0194265 - 8.GCILIMA ROUTE TO MARGATE.				
	FROM GCILIMA TAXI RANK, GCILIMA ROAD, MARGATE SERVICE TURN LEFT NKAMPINI MBAMBI HIGH SCHOOL PICK UP AND DROP OFF, MQADI STOPPING ZONE TURN RIGHT D203 BHOKODISA, STOP AT MHLABULUNGILE SCHOOL, THANDOKUHLE / SHAKA STORE DROP OFF AND PICK UP, PROCEED ALONG D203, TURN LEFT AT R61 TOWARDS MARGATE, TURN LEFT AT RAMSGATE TURN OFF, TURN LEFT IN MARINE DRIVE, TURN RIGHT INTO EMOVENI TAXI RANK, AND RETURN OPPOSITE ROUTE BACK.					
12.4	2206EV2206EZ00055166 - GCILIMA TO MARGATE					
	GCILIMA TAXI RANK, GCILIMA ROAD, MARGATE, SERVICE - TURN LEFT NKAMPINI - MBAMBI HIGH SCHOOL PICK UP AND DROP OFF, MOADI STOPPING ZONE, TURN RIGHT D203 - BHODISA, STOP AT MHLABULUNGILE SCHOOL, THANDOKUHLE / SHAKA STORE DROP OFF AND PICK UP PROCEED ALONG D203, TURN LEFT R61 TOWARDS MARGATE, TURN LEFT AT RAMSGATE TURN OFF, TURN RIGHT AT ALFORD AVENUE, TURN LEFT IN MARINE DRIVE, TURN RIGHT INTO EMOYENI TAXI RANK, RETURN OPPOSITE ROUTE BACK.					
12.5	FROM MARGATI SOUTHBROOM, AT GCILIMA PHA	TURN RIGHT INTO BUSHY VALE NO.1 PROCEED (ATHWA HIGH SCHOOL, TURN ON THE R102MARIN/ KE RAMSGATE TURN OFF ON TOLL ROAD, TURN F	ON GRAVEL ROAD (A BEACH, PICK AND	51 TOWARDS RAMSGATE, USE OLD RAMSGATE ROAD - ROAD AT COME OUT AT BUSHY VALE NO.3 D337 - MARINA BEACH, PICK UP D DROP OFF ZONE AT SOUTHBROOM, TURN LEFT ON THE R102 TO AVENUE, TURN LEFT IN R61 MARINE DRIVE TURN RIGHT INTO		
12.6	2206FG21008S1	0055171 - PORT EDWARD TO PORT SHEPSTONE				
	FROM TAXI RANK TURN RIGHT IN MARINE DRIVE - R61, PROCEED WITH MARINE DRIVE TOWARDS SHELLEY BEACH, MANABA PICK UP ON MARINE DRIVE - GOLDEN MOON, DROP OFF IN MARINE DRIVE - UVONGO BUS STOP UVONGO - MARINE DRIVE PICK UP AND DROP OFF AT ST. MICHAEL-ON- SEA PROCEED MARINE DRIVE R61 TOWARDS SHELLY BEACH, STOP AT ABRIE SPIES MARINE DRIVE AT PICK UP AND DROP OFF AT ST. MICHAEL-ON- WITH MARINE DRIVE, STOP AND PICK UP IN MARINE DRIVE (DL DRIVE-IN), PROCEED WITH MARINE DRIVE-PICK UP AND DROP OFF AT OLD MCDONALDS FARM, STOP AND DROP OFF AT PORT SHEPSTONE TECHNIKON PROCEED WITH THE R61 - TURN RIGHT AT QUARRY ROAD INTERSECTION, TURN LEFT IN BAZELY ROAD, TURN LEFT IN CONNER STREET, TURN RIGHT IN MCARTHUR STREET, TURN RIGHT IN DENNIS SHEPSTONE, TURN LEFT IN DAZELY ROAD, SULSON MANDELA DRIVE INTO PORT SHEPSTONE TAXI RANK SAME ROUTE BACK.					
12.7	2206FG22067A0	0194261 - PORT EDWARD TO PORT SHEPSTONE				
	FROM PORT EDWARD TAXI RANK TURN RIGHT TO THE ROBOT, AT THE ROBOT TURN LEFT TO R61 AND PROCEED WITH R61 TOWARDS MUNSTER PICK UP AND DROP OFF AT MUNSTER, PROCEED TO TRAFALGAR PICK UP AND DROP OFF AND PROCEED TOWARDS SAN LAMEER PICK UP AND DROP OFF MARINA BEACH PROCEED TOWARDS SOUTHBROOM BUS STOP PICK UP AND DROP. PROCEED STRAIGHT WITH R61, TURN LEFT TO ALFORD ROAD AND TURN RIGHT WITH ALFORD TO R620, PROCEED WITH R620 MARINE DRIVE TO MANABA PICK UP AND DROP OFF AT MANABA BUS STOP, PROCEED WITH MARINE DRIVE. UVONGO PICK UP AND DROP OFF UVONGO BUS STOP, PROCEED TO ST MICHAELS PICK UP AND DROP OFF AT ST MICHAELS, PROCEED TO SHELLY BEACH STOP AT ABRI SPIES PICK UP AND DROP OFF, PROCEED WITH MARINE DRIVE TOWARDS MC DONALDS FARM STOP AND DROP OFF PORT SHEPSTONE TECHNIKON PROCEED WITH R61TURN RIGHT AT QUARRY ROAD INTERSECTION TURN LEFT IN BAZLEY ROAD TURN LEFT INTO CORNNER ROAD TURN RIGHT IN MC ARTHUR STREET TURN RIGHT IN DENNIS SHEPSTONE TURN LEFT IN RYDER STREET ACROSS NELSON MANDELA INTO PORT SHEPSTONE TAXI RANK SAME ROUTE BACK TO PORT EDWARD.(CHANGE OF STARTING POINT) AS PER THE DECISION OF THE BOARD.					
12.8		0055162 - MARGATE TO PORT EDWARD				
	ROAD, PROCEEL EDWARD, PICK U THE R620 TOWA	D WITH TOLL THROUGH SOUTHBHROOM,PICK UP JP AND DROPOFF AT SAN LAMEER,PROCEED ON	AND DROP OFF SC THE R620 TOWARD STER, PROCEED ON	DL,TURN RIGHT ALFORD AVENUE 61 - TURN LEFT R61 TOLL JUTHBROOM,PROCEED ALONG R620 TOWARDS PORT JS TRAFALGAR,PICK AND DROP OFF AT TRAFALGAR PROCEED ON I THE R620 PICK UP AND DROP OFF AT IZINGOLWENI TURN		
12.9	2206FG2206FK0	0055163 - 2. PORT EDWARD /IZINGOLWENI/BRAEN	MER/MARGATE ROL	JTE.		
	FROM BRAEMAR ROAD, IZINGOLWENI, PORT EDWARD, TURN LEFT INTO BRAEMAR ROAD, PROCEED ALONG BRAEMAR ROAD TOWARDS IZINGOLWENI, TURN RIGHT - GRAVEL ROAD BRAEMAR/ NZIMANDE ROAD, ENKONENI STORE-DROP OFF AND PICK UP, PROCEED ALONG GRAVEL ROAD- ENKOMENI TOWARDS NZIMANDE, PROCEED ALONG PASS ENTABENI SCHOOL, PROCEED SOMBISI STORE, TURN LEFT D861 TO WOZA PROCEED TO BAMBULA TAXI RANK TONGAAT ROAD TOWARDS PORT EDWARD PROCEED PAST TONGASI SCHOOL, TONGASI TAXI RANK,BALUNA ROAD TURN RIGHT TOWARDS PORT EDWARD TAXI RANK SAME ROUTE BACK.					

		transport Department:	GAZETTE LGKZNG46-2023-FEB
4	State State	Transport Province of KwaZulu-Nata	I REGION: ALL
12.10	FROM PORT ED BEACH, TURN L TURN RIGHT IN	EFT TOWARDS IZINGOLWENI, NZIMAH TO IZINGOLWENI GRAVEL ROAD PASS	MAIN ROAD ROBOTS PROCEED R61 TOLL TOWARDS MARGATE, PROCEED R61 PAST PALM WE ROAD - TAR ROAD PROCEED TO THE OLD MUNSTER ROAD – MUNSTER SHOPPING CENTRE, 5 JERICO STORE, PICK UP AND DROP OFF AT GATE STORE, TONGASI ROAD D1097,TURN RIGHT JZA ROAD, TURN LEFT TO PORT EDWARD TAXI RANK.
12.11	FROM PORT ED TURN LEFT TOV INTO IZINGOLW	VARDS IZINGOLWENI. NZIMAKWE ROA ENI GRAVEL ROAD PASS JERICHO ST	NZIMAKWE ROUTE. MAIN ROAD ROBOT, PROCEED R61 TOLL TOWARDS MARGATE, PROCEED R61 PALM BEACH, ADTARR ROAD, PROCEED TO MUNSTER ROAD /MUNSTER SHOPPING CENTRE, TURN RIGHT ORE PICK UP AND DROP OFF AT GATE STORE, THONGASI ROAD D1097, TURN RIGHT D0861- ADD, TURN LEFT TO PORT EDWARD TAXI RANK.
12.12	FROM PORT ED ROAD, TURN RI ROAD, PROCEE DROP OFF AND	GHT PENDUKA TOWARDS GCILIMA AN D PASS JABULANI STORE D1095 GRA PICK UP, TURN LEFT TO D1092 NKOT	CILIMA ROUTE EDWARD TAXI RANK TOWARDS XOLO ROUTE TRIBAL AREA, PORT EDWARD/ IZINGOLWENI TARR ID MARGATE TAXI RANK, PROCEED WITH GRAVEL ROAD PENDUKA MANZAMHLOPHE GRAVEL VEL XOLO SERVICE GRAVEL ROAD, PROCEED ALONG TOWARDS GCILIMA, KWA MKHIZE STORE ? HANENI, TURN AROUND AT NKOTHANENI/THUTHUKA TAXI RANK, TURN RIGHT OKHUSHWINI ZO TAXI RANK, TURN AROUND SAME BACK.
12.13	FROM PORT ED PICK UP AND DE DROP OFF MAR	ROP OFF AT MUNSTER, PROCEED TO INA BEACH PROCEED TOWARDS SO	TE. IE ROBOT, AT THE ROBOT TURN LEFT TO R61 AND PROCEED WITH R61 TOWARDS MUNSTER TRAFALGAR PICK UP AND DROP OFF AND PROCEED TOWARDS SAN LAMEER PICK UP AND UTHBROOM BUS STOP PICK UP AND DROP OFF, PROCEED STRAIGHT WITH R61, TURN LEFT TO 620, PROCEED WITH R620 TO EMOYENI TAXI RANK, SAME ROUTE BACK TO THE RANK.
12.14	STARTING POIN IZINGOLWENI, T ROAD – ENKON PROCEED TO B	URN RIGHT- GRAVEL ROAD BREAME ENI TOWARDS NZIMAKWE, PROCEED HAMBULA TAXI RANK, THONGASI ROA	VIZINGOLWENI/ MARGATE ROUTE PORT EDWARD TURN LEFT INTO BREAMER ROAD. PROCEED ALONG BREAMER ROAD TOWARDS R INZIMAKWE ROAD, ENKONENI STORE- DROP OFF AND PICK UP, PROCEED ALONG GRAVEL) ALONG, PASS ENTABENI SCHOOL, PROCEED SOMPISI STORE, TURN LEFT D861 TO WOZA, AD TOWARDS PORT EDWARD, PROCEED PASS THONGASI SCHOOL, THONGASI TAXI RANK, AD TAXI RANK, SAME ROUTINE BACK.
12.15	FROM WOZA NK ALONG D0861 T RIGHT INTO R61	URN LEFT P69 DROP OFF KWAMHAMI	WOZA PICK AND DROP OFF KWANDELU, PROCEED TO MSINSINI PICK AND DROP OFF, PROCEED BULA, TURN RIGHT D1097, PROCEED ALONG PICK AND DROP AT THONGATHI BUS STOP, TURN ID DROP, THEN PROCEED TO PORT EDWARD AT THE ROBOT TURN RIGHT TO IZINGOLWENI AND

		transport Department: Transport Province of KwaZulu-Natal		GAZETTE LGKZNG46-2023-FEB REGION: ALL	
1)	Application Nun	nber: APP0150720	2)	Gazette Number: LGKZNG46-2023-FEB	
3)	Applicant: MN E ID NO. 62052456 Association: NG		4)	Applicant Address: PO BOX 436 NQUTHU	
5)	Existing Licence ID NO. NOT APF	B Holder: NOT APPLICABLE	6)	3135 Existing Licence Holder Address: NOT APPLICABLE	
7)	Type of applicat	ion: NEW OPERATING LICENCE	8)	Operating Licence Number: NOTAVAILABLE	
, 9)	Vehicle Type: M	INIBUS	10)	1 X 15 (SEATED) + 0 (STANDING)	
11)	Region: UMZIN	ΆΤΗΙ			
12.1	2207GY2207BP1	0047658 - NQUTHU TO DUNDEE			
		TAXI RANK, INTO P36/2 INTO R68, LEFT INTO R33 IN JTHU ALONG THE FORWARD ROUTE IN REVERSE.	TO VICTORIA ST	REET, RIGHT INTO SMITH STREET INTO DUNDEE TAXI RANK AND	
12.2	FROM NQUTHU	0047664 - NQUTU TO QHUDENI TAXI RANK INTO AND ALONG R68 AND AND TURN F VARD ROUTE IN REVERSE.	RIGHT INTO P16/	3 TO P32 KWABALOYI QHUDENI AND RETURN TO NQUTHU WITH	
12.3		0047665 - SIBONGILE TO NQUTU E ALONG L1993 INTO R68 AND PROCEED INTO NQL	JTHU TAXI RANK	AND RETURN.	
12.4	2207GY2207GY0	0047666 - MABULULWANE TO NQUTU			
12.5	FROM KWAMBATHA TRADING STORE INTO AND ALONG D1347, RIGHT INTO P54 AND PROCEED TO NOUTHU TAXI RANK AND RETURN ALONG THE				
12.6	FORWARD ROUTE IN REVERSE. 2207GY2207GY00047673 - ST. AUGUSTINE TO NOUTU FROM AUGUSTINE'S SCHOOL INTO AND ALONG D1361,RIGHT INTO R68 AND PROCEED TO NOUTHU TAXI RANK AND RETURN ALONG THE FORWARD ROUTE IN RESERVE.				
12.7	2207GY207GY207GY200047674 - SILUTSHANA TO NQUTU FROM SILUTSHANA SUB RANK INTO AND ALONG R68 TO NQUTHU TAXI RANK AND RETURN ALONG THE FORWARD ROUTE IN RESERVE				
12.8	2207GY207GY200047675 - HLATHI DAM D ALONG R05 10 NOT HU TAXI RANK AND RETURN ALONG THE FORWARD ROUTE IN RESERVE PROM HLATHI DAM SUB RANK INTO AND ALONG R05 TO NOT HU TAXI RANK AND RETURN ALONG THE FORWARD ROUTE IN RESERVE.				
12.9	2207GY2207GY0	0047676 - ISANDLWANA TO NQUTHU ANA SUB RANK INTO AND ALONG P58,TURN LEFT II		ROCEED TO NOUTHU TAXI RANK AND RETURN ALONG THE	
12.10	2207GY2207GY0	0047678 - NCEPHENI TO NQUTU II SUB TAXI RANK INTO AND ALONG P58,TURN INTO	R68 AND PROC	EED TO NQUTHU TAXI RANK AND RETURN ALONG THE FORWARD	
12.11		0050375 - MABULULWANE TO NQUTU WANE SUB TAXI RANK INTO AND ALONG D1297 INT	O R68 AND PRO	CEED TO NQUTHU TAXI RANK AND RETURN.	
12.12		0050409 - HLAZAKAZI TO NQUTHO ZI SUB TAXI RANK INTO AND ALONG D1362, INTO R(68 AND PROCEE	D TO NOUTHU TAXI RANK AND RETURN.	
12.13	2207GY2207GY0	0050410 - MBOKODWENI TO NQUTU WE TO NQUTHU INTO AND ALONG L1992, INTO R68			
12.14	2207GY2207GY0	0050411 - GRACE SUB TO NQUTU UB RANK INTO AND ALONG P53 TO NQUTHU TAXI R			
12.15	2207GY2207GY0	0050412 - GRACE SUB TO NZIMANDE UB RANK, INTO AND ALONG P54, INTO R34, RIGHT I			
12.16		0050413 - GRACE SUB TO NZIMANDE UB RANK, INTO AND ALONG P54, INTO R34, RIGHT II	NTO P251 AND F	ROCEED TO NZIMANDE MINE AND RETURN.	
12.17		0050414 - GRACE SUB TO MONDLO UB RANK TO MONDLO ALONG P411 AND RETURN.			
12.18	FROM GRACE S	0050415 - GRACE SUB TO DUNDEE UB RANK TO DUNDEE, INTO AND ALONG P54, LEFT HE DUNDEE TAXI RANK AND RETURN.	INTO AND ALON	G P34-2, INTO P33 INTO VICTORIA STREET, RIGHT INTO SMITH	
12.19	2207GY2207GY00050416 - GRACE SUB TO VRYHEID FROM GRACE SUB RANK TO VRYHEID, INTO AND ALONG P54, RIGHT INTO AND ALONG P34-2, INTO KERK –CHURCH STREET, TO THE VRYHEID TAXI RANK AND RETURN,				
12.20		0050418 - GRACE SUB TO UTRECHT UB TAXI RANK, INTO AND ALONG P54, INTO R34 (P4	1), AND PROCEE	ED TO UTRECHT, LEFT INTO UTRECHT TAXI RANK AND RETURN.	
12.21	2207GY2207J510 FROM NQUTHU	0047659 - NQUTU TO NONDWENI		ID RETURN ALONG THE FORWARD ROUTE IN REVERSE. (PICKING	
12.22	FROM NQUTHU	047669 - NQUTHU TO EMONDLO TO EMONDLO TAXI RANK ALONG P54,TURN OFF AT FURN ALONG THE FORWARD ROUTE IN REVERSE.	MASONDO CRO	SSING WHICH BECOMES R9 PICKING UP AND DROPPING OFF EN	
12.23	FROM NONDWE R34 AND PROCE			NDLO - VRYHEID ROAD CROSSING WHICH IS R17, TURN LEFT INTO ND TURN LEFT INTO VRYHEID TAXI RANK AND RETURN ALONG	

		transport Department: Transport Province of KwaZulu-Natal		GAZETTE LGKZNG46-2023-FEB REGION: ALL		
1)	Application Nun	nber: APP0150721	2)	Gazette Number: LGKZNG46-2023-FEB		
3)	Applicant: JM BI ID NO. 61021154 Association: NG		4)	Applicant Address: PO. BOX 436 NQUTHU 3135		
5)	Existing Licence ID NO. NOT APP	Holder: NOT APPLICABLE	6)	Existing Licence Holder Address: NOT APPLICABLE		
7)		ION: NEW OPERATING LICENCE	8)	Operating Licence Number: NOTAVAILABLE 1 X 15 (SEATED) + 0 (STANDING)		
9) 11)	Vehicle Type: M Region: UMZINY		10)	TX 15 (SEATED) + 0 (STANDING)		
, 12.1	2207GY2207BP1	0047658 - NQUTHU TO DUNDEE				
	RETURN TO NQI	JTHU ALONG THE FORWARD ROUTE IN REVER		REET, RIGHT INTO SMITH STREET INTO DUNDEE TAXI RANK AND		
12.2	FROM NQUTHU	0047664 - NQUTU TO QHUDENI TAXI RANK INTO AND ALONG R68 AND AND TU VARD ROUTE IN REVERSE.	RN RIGHT INTO P16/	3 TO P32 KWABALOYI QHUDENI AND RETURN TO NQUTHU WITH		
12.3		2207GY2207GY00047665 - SIBONGILE TO NQUTU FROM SIBONGILE ALONG L1993 INTO R68 AND PROCEED INTO NQUTHU TAXI RANK AND RETURN.				
12.4	2207GY2207GY00047666 - MABULULWANE TO NQUTU FROM MABULULWANE SUB TAXI RANK INTO AND ALONG D1297 INTO R68 AND PROCEED TO NQUTHU TAXI RANK AND RETURN.					
12.5	2207GY2207GY00047672 - ZICOLE TO NQUTU FROM KWAMBATHA TRADING STORE INTO AND ALONG D1347, RIGHT INTO P54 AND PROCEED TO NQUTHU TAXI RANK AND RETURN ALONG THE FORWARD ROUTE IN REVERSE.					
12.6	2207GY2207GY00047673 - ST. AUGUSTINE TO NQUTU FROM AUGUSTINE'S SCHOOL INTO AND ALONG D1361,RIGHT INTO R68 AND PROCEED TO NQUTHU TAXI RANK AND RETURN ALONG THE FORWARD ROUTE IN RESERVE.					
12.7	2207GY2207GY00047674 - SILUTSHANA TO NQUTU FROM SILUTSHANA SUB RANK INTO AND ALONG R68 TO NQUTHU TAXI RANK AND RETURN ALONG THE FORWARD ROUTE IN RESERVE					
12.8		0047675 - HLATHI DAM TO NQUTU AM SUB RANK INTO AND ALONG R68 TO NQUTH	HU TAXI RANK AND F	RETURN ALONG THE FORWARD ROUTE IN RESERVE.		
12.9			FT INTO R68 AND PF	COCEED TO NQUTHU TAXI RANK AND RETURN ALONG THE		
12.10			INTO R68 AND PROC	EED TO NQUTHU TAXI RANK AND RETURN ALONG THE FORWARD		
12.11		0050375 - MABULULWANE TO NQUTU WANE SUB TAXI RANK INTO AND ALONG D1297	INTO R68 AND PRO	CEED TO NQUTHU TAXI RANK AND RETURN.		
12.12		0050409 - HLAZAKAZI TO NQUTHO ZI SUB TAXI RANK INTO AND ALONG D1362, INT	O R68 AND PROCEE	D TO NOUTHU TAXI RANK AND RETURN.		
12.13	2207GY2207GY0	0050410 - MBOKODWENI TO NQUTU WE TO NQUTHU INTO AND ALONG L1992, INTO I	R68 PROCEED TO N			
12.14	2207GY2207GY0	0050411 - GRACE SUB TO NQUTU UB RANK INTO AND ALONG P53 TO NQUTHU TA				
12.15	2207GY2207GY0	0050412 - GRACE SUB TO NZIMANDE				
12.16	2207GY2207GY0	UB RANK, INTO AND ALONG P54, INTO R34, RIG 0050413 - GRACE SUB TO NZIMANDE				
12.17	2207GY2207GY0	UB RANK, INTO AND ALONG P54, INTO R34, RIG 0050414 - GRACE SUB TO MONDLO UB RANK TO MONDLO ALONG P411 AND RETUF		RUGED TO NZIMAINDE MINE AND KETUKN.		
12.18	FROM GRACE S	0050415 - GRACE SUB TO DUNDEE UB RANK TO DUNDEE, INTO AND ALONG P54, LI HE DUNDEE TAXI RANK AND RETURN.	EFT INTO AND ALON	G P34-2, INTO P33 INTO VICTORIA STREET, RIGHT INTO SMITH		
12.19	2207GY2207GY0	0050416 - GRACE SUB TO VRYHEID UB RANK TO VRYHEID, INTO AND ALONG P54, F	RIGHT INTO AND ALC	NG P34-2, INTO KERK -CHURCH STREET, TO THE VRYHEID TAXI		
12.20		0050418 - GRACE SUB TO UTRECHT UB TAXI RANK, INTO AND ALONG P54, INTO R34	(P41), AND PROCEF	D TO UTRECHT, LEFT INTO UTRECHT TAXI RANK AND RETURN.		
12.21	2207GY2207J510 FROM NQUTHU	0047659 - NQUTU TO NONDWENI		ID RETURN ALONG THE FORWARD ROUTE IN REVERSE.(PICKING		
12.22	2207GY2207J510 FROM NQUTHU	0047669 - NQUTHU TO EMONDLO		SSING WHICH BECOMES R9 PICKING UP AND DROPPING OFF EN		
12.23	FROM NONDWE			IDLO - VRYHEID ROAD CROSSING WHICH IS R17, TURN LEFT INTO ND TURN LEFT INTO VRYHEID TAXI RANK AND RETURN ALONG		

Province of KwaZulu-Natal REGION: ALL 1) Application Number: APPO150724 2) Gazetto Number: LGKZNG4-2023-FEB 3) Application Number: APPO150724 2) Gazetto Number: LGKZNG4-2023-FEB 3) Application: RAMBANNI TXXI ASSOCIATION(KZN) 4275 5) Existing Licence Holder: NOT APPLICABLE 6) Existing Licence Holder: Address: NOT APPLICABLE 7) Type of application: NEW OPERATING LICENCE 8) Operating Licence Number: NOTAVAILABLE 9) Vehicle Type: MINBUS 10) 1.X 15 (SEATED) + 0 (STANDING) 110 1.X 15 (SEATED) + 0 (STANDING) 12.2006 02206E20005165 - 4 PORT EDWARD / XOLO / OCLIMA ROUTE PORT EDWARD / XOLMARD MARQUET TRIBAL REAL PORT EDWARD / ZUNGOL/MEN TAR ROAD, TURN RIGHT PENDUKA TOWARDS SUBJULA COLUMA AND TOWARDS MARQUET TRIBAL REAL PORT EDWARD / ZUNGOL/MEN TAR ROAD, TURN RIGHT PENDUKA TOWARDS SUBJULA PORT EDWARD / XANARD KANARD KANAR			transport Department: Transport			GAZETTE LGKZNG46-2023-FEB
 Applicant 22 KHOWA Applicant 22 KHOWA Association: BAMBANNI TAXI ASSOCIATION(KZN) Stating Lience Holder: NOT APPLICABLE Existing Lience Holder: NOT APPLICABLE Type of application: NEW OPERATING LICENCE Wohice Type: MINIBUS Type of application: NEW OPERATING LICENCE Operating Lience Holder: NOT AVPLICABLE Type of application: NEW OPERATING LICENCE Operating Lience Holder: NOT AVAILABLE Type of application: NEW OPERATING LICENCE Operating Lience Holder: NOT AVAILABLE Type of application: NEW OPERATING LICENCE Operating Lience Holder: NOT AVAILABLE Type of application: NEW OPERATING LICENCE Operating Lience Holder: NOT AVAILABLE Type of application: NEW OPERATING LICENCE Type of application: NEW OPERATING APPLICABLE Type of application: NEW OPERATING LICENCE Type of application: NEW OPERATING LICENCE Type of application: NEW OPERATING LICENCE <li< th=""><th>4</th><th>AND AND A</th><th></th><th></th><th></th><th>REGION: ALL</th></li<>	4	AND AND A				REGION: ALL
ID NO. 511200701088 PO BIOL Association: RAMBANANI TXXI ASSOCIATION(KZN) 4275 Existing Licence Holder: NOT APPLICABLE 6 Di NO. MOT APPLICABLE 6 Type of application: NEW OPERATING LICENCE 8) Operating Licence Holder Address: NOT APPLICABLE 11 Type of application: NEW OPERATING LICENCE 8) Operating Licence Holder Address: NOT APPLICABLE 12 Zeaccozetzionseis: 4 PORT EDWARD / XXX.07 / GOLIMA ROUTE COLUMA AND TOWARD SINGARE TOWARD / XXX.07 / GOLIMA ROUTE COLUMA AND TOWARD SINGARE TAY RANK PROCEED WITH GRAVE ROAD - PROCEED AND ROWARD SINGARE TOWARD COMPACE TOWARD COMPACE ADD PROCEED AND ROWARD SINGARE TAY RANK TURK RUBH - OPENIZATION ROWARD ROWARD ROWARD SINGARE TAY RANK TURK RUBH - OPENIZATION ROWARD ROWARD ROWARD ROWARD SINGARE TAY RANK TURK RUBH - OPENIZATION ROWARD ROWAR	1)	Application Nur	nber: APP0150724	2)	Gazette Numbe	er: LGKZNG46-2023-FEB
9) Existing Licence Holder: NOT APPLICABLE 9) Existing Licence Holder: Address: NOT APPLICABLE 7) Type of application: NEW OPERATING LICENCE 9) Operating Licence Number: NOT AVAILABLE 9) Vehicle Type: MINIBUS 10) 1.X 15 (SEATED) + 0 (STANDING) 111 Region: UCI-OGNINI 1.X 15 (SEATED) + 0 (STANDING) 122 200602206E200005166 - 4 PORT EDWARD / XOLO / OCLUMA ROUTE 1.X 15 (SEATED) + 0 (STANDING) 124 220600200E2000205166 - 4 PORT EDWARD / XOLO / OCLUMA ROUTE 1.X 15 (SEATED) + 0 (STANDING) 124 220600200E200020516 - 4 PORT EDWARD / XOLO / OCLUMA ROUTE 1.X 15 (SEATED) + 0 (STANDING) 124 220600200E20019230 - 5 COLUMA TO NORREX COLO FORCUPE TIME AREA PORT EDWARD / IZMOROUNE AND SANE ACOL FORCUP PROP OFF MAD ISTOPPING ZONE: TURN ROHT 12005 - 5 COLUMA TO NORREX E COLUMA TO NORREX LES TORES HOUSE - 5 COLUMA TO NORREX E COLOR THANG NAKE STOPPING ZONE: TURN ROHT 1203 - 5 COLUMA TO NARREX E STOPPING ZONE: TURN ROHT 1203 - 5 COLUMA TO NARREX E STOPPING ZONE: TURN ROHT 1203 - 5 COLUMA TO NARREX E STOPPING ZONE: TURN ROHT 1203 - 5 COLUMA TO NARREX E STOPPING ZONE: TURN ROHT 1204 - 20400200 - 75 MOADING TO NARREX E TURN ROHT 1204 - 2040020000000000000000000000000000	3)	ID NO. 5411200	701088	4)		ess:
ID NO. NOT APPLICABLE Y NOT APPLICABLE 7) Type of application: NEW OPERATING LICENCE 8) Operating Licence Number: NOTAVAILABLE 9) Vehicle Type: ININIBUS 10) 1 X 15 (SEATED) + 0 (STANDING) 111 2006/02008E20005816 - 4 PORT EDWARD / XOLO / OLUMA ROUTE 121 2006/02008E20005816 - 4 PORT EDWARD / XOLO / OLUMA ROUTE 121 2006/02008E20005816 - 4 PORT EDWARD / XOLO / OLUMA ROUTE 122 2006/02008E20005816 - 4 PORT EDWARD / XOLO / OLUMA ROUTE 123 2006/02008E20005426 - 300 PRACE DROUTE TIBBLA ARCA PORT EDWARD / ZUNCOLVENT TAR ROAD TURN RIGHT FOR DAD ROUTE ROUTE 124 22006/02008E20014283 - 300 UMA TO MARQATE CAOP PROCEDED WITH GRAVEL ROAD - PROVIDER ANAX 124 22006/02008E20014283 - 300 UMA TO MARQATE DUILET TAKAMENNABANBI HORI SCHOOL PICK UP BROP OFF MAD DUIL IP FOOCED ALONG DUIL 123 22006/02008E20014283 - 300 UMA TO MARQATE CULLINA TAXI RANK 124 22006/02008E20014283 - 300 UMA TO MARQATE CULLINA TAXI RANK 125 22006/02008E20014283 - 300 UMA TO MARQATE CULLINA TAXI RANK 126 22006/02008E20014286 - 300 UMA TO MARQATE TIBLE FT KAMENIN MEMARI BIOR TAXI RANK BROKE, UP AND DROP OFF. MAD DI KO P 127 22006/02008E20014286 - 300 UMA TO MARQATE TAXI RANK 128 22006/02008E20014286 - 300 UMA ROAL RANK TO SILVI			. ,			
 9) Vehicle Type: MINIBUS 10) 1 X 15 (SEATED) + 0 (STANDING) 11. Region: UGU-GOWINI 12. 2006/2002005066 - PORT EDWARD / XOLO / GOLIMA ROUTE PORT EDWARD / XAR RANK TOWARDS XOLO ROUTE TIRAL AREA, PORT EDWARD / ZINGOLWENI TAR ROAD, TURN RIGHT PENDUKA TOWARDS 12. 2006/2002005066 - PORT EDWARD / XOLO / GOLIMA ROUTE PORT EDWARD / XAR RANK TOWARDS XOLO ROUTE TIRAL AREA, PORT EDWARD / ZINGOLWENI TAR ROAD, TURN RIGHT PENDUKA TOWARDS 12. 2006/2002005019428 - GOLIMA TO MARGATE TAR KROCEED WITH GAANE, TURN RIGHT - OKHUSHWINI GRAVEL ROAD. THOKOTHE ROAD - SERVI 12. 2006/2002005019428 - GOLIMA TO MARGATE GOLIMA TAXI RANK. 12. 2006/2002005019428 - GOLIMA TO MARGATE GOLIMA TAXI RANK. 12. 2006/2002005019428 - GOLIMA TO MARGATE GOLIMA TAXI RANK. 12. 2006/2002005019428 - GOLIMA TO MARGATE GOLIMA TAXI RANK. 12. 2006/2002005019428 - GOLIMA TO MARGATE GOLIMA TAXI RANK. 12. 2006/2002005019428 - GOLIMA TO MARGATE GOLIMA TAXI RANK. 12. 2006/2002005019428 - GOLIMA TO MARGATE GOLIMA TAXI RANK. 13. 2006/2002005019428 - GOLIMA TO TUR LEFT A KAMBORI TURN GET TURN DET TA KAMBORI MICH SCHOOL PICK UP PROCEED ALOND OFF. MARDIN TO MARGATE SERVICE TURN LEFT IN MARBINE HICH SCHOOL PICK UP RAD DROP OFF. MADDIN TURN MARKI RETURN SAME BACK TO GOLIMA. 13. 2006/2002005196 - GOLIMA TO TUR TO MARGATE. 14. 2006/2002005196 - GOLIMA TO TUR DARGATE SERVICE TURN LEFT IN KAMPINI MEANBI HICH SCHOOL PICK UP AND DROP OFF. MADDIN UP TO MARGATE MARDIN DOS MARGATE. 14. 2006/2002005196 - GOLIMA TO TUR DARGATE SERVICE TURN LEFT NKAMPINI MEANBI HICH SCHOOL PICK UP AND DROP OFF. MADDIN UP TO MARGATE MARGATE MARGATE MARDIN MEANBI HICH SCHOOL PICK UP AND DROP OFF. MADDIN UP TO MARGATE TAR AND AND AND TO TAXI RANK. TURN RIGHT TA RANK TURN RIGHT TA RANK TURN RIGHT TA RANK AND FEURO PORTISE ROUTE BACK. 14. 2006/2002000000000000000000000000000000	5)			6)		
 Vehicle Type: MINIEUS 10) 1 X 15 (SEATED) + 0 (STANDING) 111 112 112 112 112 113 114 114 114 114 114 115 115 115 115 116 116 116 116 116 116 117 116 116	7)	Type of applica	tion: NEW OPERATING LICENCE	8)	Operating Lice	nce Number: NOTAVAILABLE
 2086 CO2208E200056166 - 4 PCM EDWARD, VXLO / COLIMAR ROUTE 2086 CO2208E200056166 - 4 PCM EDWARD VXLO / COLIMAR ROUTE 2086 CO2208E2001567 - COLIMAR DO MARGATE TAXI RANK PROCEED WITH GRAVE ROAD -PENDUKA MALZAMELOPHE ORZEL ROAD PROCEED PCS JABULA 2107 ED 1002 XMOKENI, TURN AROUND AT NKOKENI, TUTUKA TAXI RANK, TURN RIGHT - OKHUSHWINI GRAVEL ROAD PROCEED PCS JABULA 212 ZOSE CO208E20015423 - CULIMA TO MARGATE GOLIMA TAXI RANK, TURN RIGHT - OKHUSHWINI GRAVEL ROAD - THOKOTHE ROAD - SERVI 212 ZOSE CO208E20015423 - CULIMA TO MARGATE GOLIMA TAXI RANK, TURN RIGHT - OKHUSHWINI GRAVEL ROAD - THOKOTHE ROAD - SERVI 212 ZOSE CO208E20015423 - CULIMA TO MARGATE GOLIMA TAXI RANK. 212 ZOSE CO208E20015423 - SOLIMA RO MARGATE GOLIMA TAXI RANK. 212 ZOSE CO208E20015423 - SOLIMA RO MARGATE LINK LET 1 KAMMENDE BORK. 212 ZOSE CO208E20015425 - SOLIMA RO MARGATE LINK LET 1 KAMARGATE UNN OF, TURN RIGHT ALFORD AVENUE, TURN LEFT I MARRINE DRIVE. 212 ZOSE CO208E200154263 - SOLIMA ROUTE TO MARGATE UNN OF, TURN RIGHT ALFORD AVENUE, TURN LEFT IN MARRINE DRIVE. 212 ZOSE CO208E200154265 - SOLIMAR ROUTE TO MARGATE. 212 ZOSE CO208E200154265 - SOLIMAR ROUTE TO MARGATE. 212 ZOSE CO208E200154265 - SOLIMAR ROUTE TO MARGATE. 212 ZOSE CO208E200154265 - GOLIMA ROAD, MARGATE, SERVICE - TURN LEFT NKAMPINI MBANBI HIGH SCHOOL, PICK UP AND DROP OFF, MOAD TO MARGATE 212 ZOSE CO208E200055165 - GOLIMA ROAD, MARGATE, SERVICE - TURN LEFT NKAMPINI MBANBI HIGH SCHOOL, PICK UP AND DROP OFF, MOAD I STOPPING ZONE. 212 ZOSE CO208E20005166 - GOLIMA ROAD, MARGATE, SERVICE - TURN LEFT NKAMPINI MBANBI HIGH SCHOOL, PICK UP AND DROP OFF, MOAD I TURN KIGHT DOX RUNG. 212 ZOSE CO208E20005166 - GOLIMA ROAD, MARGATE, SERVICE - TURN LEFT NKAMPINI MBANBI HIGH SCHOOL, PICK UP AND DROP OFF, MOAD I TURN KIGHT DOX RUNG. 212 ZOSE CO208E20005166 - GO		Vehicle Type: M	IINIBUS	,	1 X 15 (SEATED	D) + 0 (STANDING)
 PORT EDWARD TAXI RANK TOWARDS XOLO ROUTE TRIBLA AREA. PORT EDWARD / ZUNGU/KEN TAR ROAD TURN RIGHT PENDUKA TOWARDS GUILAN KWAMMCHZ AT XI RANK PROCEED WITH RARVE ROAD FROM TOWARDS GUILAN KWAMMCHZ AT ALTORE - DROP OFF AND PICK UP TURN ROMT TO MUSERNAL TOWARDS AND PROCEED ALTON TOWARDS GUILAN KWAMMCHZ AT ALTORE - DROP OFF AND PICK UP TURN ROMT TO KUNGHMINI GRAVEL ROAD - THOROTHE ROAD - SERVI ROAD TOWARDS GUILANZ TAXI RANK. TURN RADOUD SAME ROUTE BACK. 122 206E02206E200194283 - GCILIMA TO MARGATE GCILIMA TAXI RANK FROM GULIMA FA DARARTE, SERVICE TURN LEFT INAMPINIMEMABILIGH SCHOOL PICK UP DROP OFF MAD DISTOPPING ZONE, TURN RIGHT D205 BHOKODIA, STOPPING ZONE, TURN RIGHT AT ALFORD AVENUE, TURN RIGHT D205 BHOKODIAS. 123 206E022008E220019426 - GCILIMA ROUTE TO MARGATE. SERVICE TURN RIGHT AT ALFORD AVENUE, TURN RIGHT D205 BHOKODIAS. 124 206E02208E220019426 - GCILIMA ROUTE TO MARGATE. 125 206E02208E220019426 - GCILIMA TAXI RANK, GCILIMA ROAD, MARGATE. SERVICE TURN LEFT IN KAMPINI MBAMBI HIGH SCHOOL PICK UP AND DROP OFF. MADDI STOPPING ZONE, TURN RIGHT D205 DAVENDE, TURN RIGHT	11)	Region: UGU-O	GWINI			
 FROM GCILIMA R-D MARGATE. SERVICE TURN LETT NKAMPINI-MBAMBI HIGH SCHOOL PICK UP DROP OFF MQADI STOPPING ZONE. TURN RIGHT D285 BHOKKODRA, STOP AT MHLABULUNGLE SCHOOL. THANDOKUHLE STORESHAKA STORE DROP OFF AND PICK UP. PROCEED ALONG D203. TURN LETT RISK MARGATE TURN SAME BACK TO GOLIMA. 22020020200192026 20194286. S GOLIMA ROAD, MARGATE STRVICE TURN LETT NKAMPINI MBAMBI HIGH SCHOOL PICK UP AND DROP OFF. MQADI STOPPING ZONE. TURN RIGHT ZON RIGHT ZON TURN LETT NKAMPINI MBAMBI HIGH SCHOOL PICK UP AND DROP OFF. MQADI STOPPING ZONE TURN RIGHT ZONE TURN RIGHT ZON BOHKO ROBING ZONE TURN RIGHT ZON BOHKO ROBING ZONE TURN RIGHT ZON BOHKO ROBING ZONE TURN RIGHT ZON BOHKO ROPOSTER ROUTE BACK. 2208EV2208E200194286. GOLIMA ROAD, MARGATE SERVICE. TURN LEFT NKAMPINI MBAMBI HIGH SCHOOL PICK UP AND DROP OFF. MQADI STOPPING ZONE TURN RIGHT ZON BOHKO ROPOSTER ROUTE BACK. 2208EV2208E200194286. GOLIMA TO MARGATE 2208EV2208E20005168. GOLIMA TO MARGATE 2208EV2208E200194264. HAVISTAIN ROM RIGHT ZONE, TURN LEFT NKAMPINI - MBAMBI HIGH SCHOOL PICK UP AND DROP OFF. MQADI STOPPIN ZONE, TURN RIGHT ZO	12.1	PORT EDWARD GCILIMA AND TO STORE D1095 G LEFT TO D1092) TAXI RANK TOWARDS XOLO ROUTE TRI DWARDS MARGATE TAXI RANK PROCEEI IRAVEL XOLO SERVICE GRAVEL ROAD PI NKONENI, TURN AROUND AT NKONENI /	BAL AREA, PORT EDWAR) WITH GRAVEL ROAD -PE ROCEED ALONG TOWARD TUTUKA TAXI RANK, TURI	enduka manzamhlo S gdilima, kwamkh	OPHE GRAVEL ROAD PROCEED PASS JABULANI IZA STORE - DROP OFF AND PICK UP TURN
 D203-BHOKODISA, STOP AT MILABULUNGIE SCHOOL, THANDOKUHLE STORE/SHAKA STORE DORO OF FAND PICK UP, PROCEED ALONG D203, TURN LEFT RST TOWARDS MARGATE, TURN LEFT AT RAMSCATE TURN OFF. TURN RIGHT AT ALFORD AVENUE, TURN LEFT IN MARINE DRIVE, TURI INTO EMOYENI TAXI RANK, RETURN SAME BACK TO GCILIMA. 220502206E20194265 - S GCILIMA ROAD, MARGATE SERVICE TURN LEFT NKAMPINI MBAMBI HIGH SCHOOL PICK UP AND DROP OFF. MOAD STOREM SCANE TURN RIGHT D203 BHOKODISA, STOP AT MILABULUNGILE SCHOOL. THANDOKUHLE / SHAKA STORE DROP OFF. AND PICK UP PROCEED ALONG D203, TURN LEFT AT RR1 TOWARDS MARGATE. 220502206E20194266. GCILIMA ROAD, MARGATE, SERVICE - TURN LEFT NKAMPINI - MBAMBI HIGH SCHOOL PICK UP AND DROP OFF. MOAD IX ZONE, TURN RIGHT D203, BHODISA, STOP AT MILABULUNGILE SCHOOL, THANDOKUHLE / SHAKA STORE DROP OFF. AND PICK UP PROCEED ALONG D203, TURN LEFT AT R81 TOWARDS MARGATE. 220502206E20194264. MUTSINI TO MARGATE. 220502206E20194264. MUTSININI TO MARGATE. 22060220055166 - GCILIMA TO MARGATE. 2206022005019426 - MUTSININI TO MARGATE. 2206022005019426 - MUTSININI TO MARGATE. 2206022005019426 - MUTSININI TO MARGATE. 220602200520194264 - MUTSININI TO MARGATE. 220602200520019426 - MUTSININI TO MARGATE. 220602200520194264 - MUTSININI TO MARGATE. 2206022005200194264 - MUTSININI STORE, PROCEED WITH GRAVEL ROAD TO MANKINTSHAME PICK UP AT MBHOLE BUS STOP. TURN RIGHT TO MARGATE TAXI RANK. 220602200520194264 - MUTSININI TO MARGATE. 2206022005420054200542005420054200542005	12.2	2206EO2206EZ0	0194263 - GCILIMA TO MARGATE GCILIM	A TAXI RANK.		
 FROM GCILIMA TAXI RANK, GCILIMA ROAD, MARGATE SERVICE TURN LEFT NKAMPINI MBAMBI HIGH SCHOOL PICK UP AND DROP OFF, MQADI STOPPING ZONE TURN RIGHT D203 BHOKODISA, STOP A TIMULABULUNGLE SCHOOL THANDOKILLE / SHARA STORE DROP OFF AND PICK UP, PROCEED AL ONG 2023, TURN LEFT I R& 1700 ARAGATE. TURN LEFT IN RAMRED RRIVE, TURN RIGHT INTO EMOYEMI TAXI RANK, AND RETURN OPPOSITE ROUTE BACK. 12.4 2206E20205200505166 - GCILIMA TO MARGATE 12.5 GCILIMA TAXI RANK, GCILIMA ROAD, MARGATE, SERVICE. TURN LEFT IN MAMPINI - MBAMBI HIGH SCHOOL PICK UP AND DROP OFF. MGADI STOPPIN D203, TURN LEFT ROUTE BACK. 12.6 JCILIMA TAXI RANK, GCILIMA ROAD, MARGATE, SERVICE. TURN LEFT NKAMPINI - MBAMBI HIGH SCHOOL PICK UP AND DROP OFF. MGADI STOPPIN D203, TURN LEFT ROMONE MARGATE. TURN LEFT ROMONE MARGATE. TURN LEFT ROMONE MARGATE. TURN LEFT ROMONE MARGATE, TURN LEFT ROMONE MARGATE, TURN LEFT NKAMPINI - MGARTA E ALFORD AVENUE, TURN RIGHT TO D1061 AT BANGUNS TORE PICK UP RANGONE SCHOLALKE, TURN RIGHT TO DARGE AND TO MANGATE PICK UP AND DROP CHE NOVER D1000 AND AND D1061 AT BANGUNS TORE. 12.5 2208EV2208EZ00194264 - MVUTSHINI TO MARGATE. 12.6 2208EV2208EZ00194264 - MVUTSHINI TO MARGATE. 12.6 2208EV2208EZ00194264 - MVUTSHINI TO MARGATE PICK UP AND DROP OFF RAMSGATE TURN LEFT WITH ROBONE GAMALAKE, TURN RIGHT INTO ARAGATE ANI RANK, KRUTKIN OPOSITE ROUTE BACK. 12.6 2208EZ2100CV0005517 - GCILIMA TO MARGATE FURU RE ROUTE BACK. 12.7 2208EZ2100CV0005517 - GCILIMA TO MARGATE TAXI RANK. 12.7 RANGATE TURN LEFT IN R1 MARRINE DRIVE PROCEED ON THE R0 TOWARDS RAMSGATE, USE OLD RAMSGATE ROAD - ROAD A' SOUTHBROOM, TURN RIGHT TIN D BUSHY VALE NO. 1 PROCEED ON THE R01 TOWARDS RAMSGATE, USE OLD RAMSGATE ROAD - ROAD A' SOUTHBROOM, TURN RIGHT TIN REQUERT ROAD TO PORT SHEPSTONE 12.7 2208FG2005801055171 - PORT EDWARD TO PORT SHEPSTONE 12.7 2208FG2005801055171 - PORT EDWARD TO PORT SHEPSTONE 12.8 2208FG2007A00		D203- BHOKODI TURN LEFT R61	SA, STOP AT MHLABULUNGILE SCHOOL, TOWARDS MARGATE, TURN LEFT AT RA	THANDOKUHLE STORE/S MSGATE TURN OFF, TUR	HAKA STORE DROP	OFF AND PICK UP, PROCEED ALONG D203,
 STOPPING ZONE TURN RIGHT D203 BHOKODISA. STOP AT MILABULUNGILE SCHOOL, THANDOKULE / SHAKA STORE DROP OFF AND PICK UP, PROCEED ALONG 023, TURN LEFT IN RRINE DRIVE, TURN RIGHT INTO EMOYENI TAXI RANK, AND RETURN OPPOSITE ROUTE BACK. 22066V2206E20065166 - GCILIMA TO MARGATE GCILIMA TAXI RANK, GLIMA TO MARGATE, SERVICE - TURN LEFT NKAMPINI - MBAMBI HIGH SCHOOL PICK UP AND DROP OFF, MOADI STOPPIN ZONE, TURN RIGHT D203 - BHODISA, STOP AT MILABULUNGILE SCHOOL, THANDOKUHLE / SHAKA STORE DROP OFF, MOADI STOPPIN ZONE, TURN RIGHT TO 203 - BHODISA, STOP AT MILABULUNGILE SCHOOL, THANDOKUHLE / SHAKA STORE DROP OFF, MOADI STOPPIN ZONE, TURN RIGHT TO WARDS MARGATE. TURN LEFT AT RANKGARTE TURN OFF. TURN RIGHT AL FOR AVENUE, TURN LEFT IN TOWARDS MARGATE. TURN RIGHT AL FOR AVENUE, TURN LEFT IN TOWARDS MARGATE. TURN RIGHT AL FOR AVENUE, TURN RIGHT TO DROYENI TAXI RANK, RETURN OPPOSITE ROUTE BACK. 2206EV200E220194264 - MVUTSHINI TO MARGATE. 2206EV200E220194264 - MVUTSHINI STORE, PROCEED WITH GRAVEL ROAD TO MANKUNTSHANE PICK UP AT MBHELE BUS STOP, TURN RIGHT TO DROYENI TAXI RANK, RECOLED ALD RANG POP KANGBARA. 2206EV200E220194264 - MVUTSHINI STORE, PROCEED WITH GRAVEL ROAD TO MANKUNTSHANE PICK UP AT MBHELE BUS STOP, TURN RIGHT TO DROYENI TAXI RANK, SAME ROUTE BACK TO MVUTSHINI. 2206EV220E220102Y0055167 - GCILIMA TO MARGATE TAXI RANK 2206EV2200E220194264 - MVUTSHINI STORE, PROCEED ON GRAVEL ROAD COME OUT AT BUSHY VALE NO.3 0337 - MARINA BEACH, PICK UP AND DROP OFF AND RANGATE TAXI RANK. SAME ROUTE BACK TO MVUTSHINI. 2206EV22010CY0005517 - GCILIMA TO MARGATE TAXI RANK 2206EV22010CY0005517 - GCILIMA TO MARGATE TAXI RANK 2206EV22100CY005517 - GCILIMA TO MARGATE TAXI RANK 2206EV22100CY005517 - PORT EDWARD TO PORT SHEPSTONE 2206EV22100CY005517 - PORT EDWARD TO PORT SHEPSTONE 2206EV220057400194261 - NARAINE DRIVE - ROOCEED WITH MARINE DRIVE TOWARDS SALELEY BEACH	12.3	2206EO2206EZ0	0194265 - 8.GCILIMA ROUTE TO MARGAT	E.		
 GCILIMA TAXI RANK, GCILIMA ROAD, MARGATE, SERVICE - TURN LEFT NKAMPINI - MBAMBI HIGH SCHOOL PICK UP AND DROP OFF, MQADI STOPPIN ZONE, TURN RIGHT 1203 - BHODISA, STOP AT MHLABULUNGLE SCHOOL, THANDOKUHL<i>J</i> / SHAKA STORE DROP OFF AND PICK UP PROCEED ALOND IZOJ, TURN LEFT RI TOWARDS MARGATE, TURN LEFT AT RAMKSCATE TURN OFF, TURN RIGHT AT ALFORD AVENUE, TURN LEFT IN MARINE DRIVE, TURN RIGHT INTO EMOYENI TAXI RANK, RETURN OPPOSITE ROUTE BACK. 12.5 2206E/2206E/20194264 - MVUTSHINI TO MARGATE. FROM MVUTSHINI STAR POINTS TAXI RANK, RPROCEED WITH GRAVEL ROAD TO MANKUNTSHANE PICK UP AT MBHELE BUS STOP, TURN RIGHT TO D1091 AT BANGUNI STORE PICK UP BANGUNI STORE, PROCEED THEN TURN LEFT INTO GRAVEL ROAD TO MARGATE.PORCEED WITH MARINE DRIVE TURN RIGHT TO AMAGATE TAXI RANK, SME ROUTE BACK TO MVUTSHINI. 12.6 2205E/221002/0005617 - CGLIMA TO MARGATE TAXI RANK. FROM MARGATE TAXI RANK TURN LEFT I TR 700 FOFF RAMSGATE TURN LEFT WITT MR20 TO MARGATE.PROCEED WITH MARINE DRIVE TURN RIGHT TO MARGATE TAXI RANK. 12.6 2205E/201507 - CGLIMA TO MARGATE TAXI RANK. 12.7 2056/2016/201507 - CGLIMA TO MARGATE TAXI RANK. 12.8 2005(201085105517 - CGLIMA TO MARGATE TAXI RANK. 12.7 2005(2010851005517 - CGLIMA TO MARGATE TURN OFT THE R102 RAMSGATE, TAKE RANSGATE TURN OFT ON TOLL ROAD, TURN RIGHT AT ALFORD AVENUE, TURN LEFT IN ROMANNA BEACH, PICK AND DOPO OFF AT SUMANNA BEACH, PICK UP AND DORPO O		STOPPING ZONE TURN RIGHT D203 BHOKODISA, STOP AT MHLABULUNGILE SCHOOL, THANDOKUHLE / SHAKA STORE DROP OFF AND PICK UP, PROCEED ALONG D203, TURN LEFT AT R61 TOWARDS MARGATE, TURN LEFT AT RAMSGATE TURN OFF, TURN LEFT IN MARINE DRIVE, TURN RIGHT				
 ZONE, TURN RIGHT 1203. BHODISA, STOP AT MHLABULUNGLE SCHOOL, THANDOKUNLE? SHAKA STORE DROP OFF AND PICK UP PROCEED ALON D203, TURN LEFT AT RANK, RETURN OPPOSITE ROUTE BACK. 12.5 2206EV208622019426 - MVUTSHINI TO MARGATE. FROM MVUTSHINI STAR POINTS TAXI RANK, RETURN OPPOSITE ROUTE BACK. 12.6 2206EV208622019426 - MVUTSHINI TO MARGATE. FROM MVUTSHINI STAR POINTS TAXI RANK, RPROCEED WITH GRAVEL ROAD TO MANKUNTSHANE PICK UP AT MBHELE BUS STOP, TURN RIGHT TO D1091 AT BANGUNI STORE PICK UP BANGUNI STORE, PROCEED THEN TURN LEFT INTO FASCADALE ROAD TO RAMSGATE PICK UP AND DROP OFF RANKSGATE TURN LEFT WITH R620 TO MARGATE-PROCEED WITH MRINE DRIVE TURN RIGHT TO MARGATE TAXI RANK, SAME ROUTE BACK TO MVUTSHINI. 12.6 200E22100CY00056167 - GCILIMA TO MARGATE TAXI RANK SOUTBBROOM, TURN RIGHT INTO DISASY VALE DO.1 PROCEED ON THE R61 TOWARDS RAMSGATE, USE OLD RAMSGATE ROAD - ROAD AT SOUTBBROOM, TURN LEFT IN R61 MARINE DRIVE PROCEED ON GRAVEL ROAD DORP OFF ZONE AT SOUTHBROOM, TURN LEFT ON THE ROAD - ROAD AT A SOUTBBROOM, TURN RIGHT AT ALFORD AVENUE, TURN LEFT IN R61 MARINE DRIVE TON TO PORT STAMSGATE TAXI RANK SOUTBBROOM, TURN RIGHT INTO DORT SHE DO.1 PROCEED ON GRAVEL ROAD COME OUT A BUSHY VALE NO 3 D337 - MARINA BEACH, PICK AND DROP OFF ZONE AT SOUTHBROOM, TURN LEFT ON THE R1027 RAMSGATE TURN RIGHT STAN RANK 12.7 2206FG21008S10055171 - PORT EDWARD TO PORT SHEPSTONE FROM TAXI RANK TURN RIGHT TO PORT SHEPSTONE FROM TAXI RANK, TURN RIGHT NO PROTE SHELLY BEACH, DAND ROP OFF AT OLD AND ROP OFF AT NUCHARY ROAD DROP OFF AT NUCHARY ROAD DROP OFF AT OLD AND ROP OFF AT NUCHARY ROAD DROP OFF AT NUCHARY ROAD DROP OFF AT OLD AND ROP OFF AT NUCHARY ROAD DROP OFF AT NUCHARY ROAD DROP OFF AT OLD AND ROP OFF AT NUCHARY ROAD DROP OFF AT NUCHARY ROAD DROP OFF AT OLD AND ROP OFF AT NUCHARY ROAD DROP OFF AT NUCHARY ROAD DROP OFF AT O	12.4	4 2206EV2206EZ00055166 - GCILIMA TO MARGATE				
 FROM MYUTSHINI STAR POINTS TAXI RANK, PROCEED WITH GRAVEL ROAD TO MANKUNTSHANE PICK UP AT MBHELE BUS STOP, TURN RIGHT TO D1091 AT BANGUNI STORE PICK UP BANGUNI STORE, PROCEED THEN TURN LEFT INTO GRAVEL ROAD CATLANDS TOWARDS GAMALAKHE, TURN RIGHT INTO FASCADALE ROAD TO RANSGATE FICK UP AND DDROP OFF RANSGATE TURN LEFT WITH R620 TO MARGATE-PROCEED WITH MARINE DRIVE TURN RIGHT TO MARGATE TAXI RANK, SAME ROUTE BACK TO MVUTSHINI. 2206E22100CV00055167 - GCILIMA TO MARGATE TAXI RANK FROM MARGATE TAXI RANK TURN LEFT IN R01 MARINE DRIVE PROCEED ON THE R61 TOWARDS RAMSGATE, USE OLD RAMSGATE ROAD - ROAD A' SOUTHBROOM, TURN RIGHT INTO BUSHY VALE NO.1 PROCEED ON GRAVEL ROAD COME OUT AT BUSHY VALE NO.3 D337 - MARINA BEACH, PICK UJ AT GCILIMA PHATHWA HIGH SCHOL, TURN ON THE R102MARINA BEACH, PICK AND DROP OFF ZONE AT SOUTHBROOM, TURN LEFT IN R01 MARINA EDRIVE PROCEED ON THE R01 MARINA BEACH, PICK UP AND SOUTHBROOM, TURN RIGHT INTO BUSHY VALE NO.1 PROCEED ON THE R102MARINA BEACH, PICK AND DROP OFF ZONE AT SOUTHBROOM, TURN LEFT IN R01 TARINA EDRIVE TURN ON THE R102MARINA BEACH, PICK AND DROP OFF Z ZONE AT SOUTHBROOM, TURN LEFT IN R01 TARINA EDRIVE TURN RIGHT INTO EMOYEN TAXI RANK. 2206FG21008510055171 - PORT EDWARDD TO PORT SHEPSTONE FROM TAXI RANK TURN RIGHT IN MARINE DRIVE - R01, PROCEED WITH MARINE DRIVE TOWARDS SHELLEY BEACH, MANABA PICK UP ON MARINE DRIVE - GOLDEN MOON, DROP OFF IN MARINE DRIVE VIGUD DRIVEND, PROCEED WITH MARINE DRIVE PICK UP AND DROP OFF AT ST. MICHAEL DRIVE - GOLDEN MOON, DROP OFF IN MARINE DRIVE (JOLD DRIVE), PROCEED WITH MARINE AT PICK UP AND DROP OFF AT ST. MICHAEL DRIVE, STOP AND DROP OCFF IN MARINE DRIVE (JOLD DRIVE), PROCEED WITH MARINE DRIVE -PICK UP AND DROP OFF AT ST. MICHAEL SHEPSTONE, TURN LEFT IN BAZELY ROAD, TURN LEFT IN CONTRES THREET, TURN RIGHT IN MCARTHUE AT EUCK UP AND DROP OFF AT ST. MICHAELS PICK UP AND DROP OFF AMARINE DRIVE (JOLD DRIVE), PICK UP AND DROP OFF AT ST. MICHAELS PICK UP AND DROP OFF AT A DUARRY FOAD INTERSECTION, TURN L		GCILIMA TAXI RANK, GCILIMA ROAD, MARGATE, SERVICE - TURN LEFT NKAMPINI - MBAMBI HIGH SCHOOL PICK UP AND DROP OFF, MQADI STOPPINI ZONE, TURN RIGHT D203 - BHODISA, STOP AT MHLABULUNGILE SCHOOL, THANDOKUHLE / SHAKA STORE DROP OFF AND PICK UP PROCEED ALONG D203, TURN LEFT R61 TOWARDS MARGATE, TURN LEFT AT RAMSGATE TURN OFF, TURN RIGHT AT ALFORD AVENUE, TURN LEFT IN MARINE DRIVE, TURN RIGHT INTO EMOYENI TAXI RANK, RETURN OPPOSITE ROUTE BACK.				ORE DROP OFF AND PICK UP PROCEED ALONG
 D1091 AT BANGUNI STORE PICK UP BANGUNI STORE, PROCEED THEN TURN LEFT INTO GRAVEL ROAD OATLANDS TOWARDS GAMALAKHE, TURN RIGHT INTO FASCADALE ROAD TO RAMSGATE PICK UP AND DROP OFF RAMSGATE TURN LEFT WITH R620 TO MARGATE-PROCEED WITH MARINE DRIVE TURN RIGHT TO MARGATE TAXI RANK, SAME ROUTE BACK TO MVUTSHINI. 2206EZZ100CY00055167 - GCILIMA TO MARGATE TAXI RANK FROM MARGATE TAXI RANK TURN LEFT IN R61 MARINE DRIVE PROCEED ON THE R61 TOWARDS RAMSGATE, USE OLD RAMSGATE ROAD - ROAD A' SOUTHBROOM, TURN RIGHT INTO BUSHY VALE NO.1 PROCEED ON GRAVEL ROAD COME OUT AT BUSHY VALE NO.3 D337 - MARINA BEACH, PICK AND DROP OFF ZONE AT SOUTHBROOM, TURN RIGHT INTO BUSHY VALE NO.1 PROCEED ON GRAVEL ROAD COME OUT AT BUSHY VALE NO.3 D337 - MARINA BEACH, PICK AND DROP OFF ZONE AT SOUTHBROOM, TURN RIGHT INTO BUSHY VALE NO.1 PROCEED ON GRAVEL ROAD COME OUT AT BUSHY VALE NO.3 D337 - MARINA BEACH, PICK AND DROP OFF ZONE AT SOUTHBROOM, TURN RIGHT INTO EMOYENI TAXI RANK. 2006FG21008S10055171 - PORT EDWARD TO PORT SHEPSTONE FROM TAXI RANK TURN RIGHT IN MARINE DRIVE - R61, PROCEED WITH MARINE DRIVE TOWARDS SHELLEY BEACH, MANABA PICK UP ON MARINE DRIVE - GOLDEN MOON, DROP OFF IN MARINE DRIVE - VUNODG O SUS STOP UVONGO - MARINE DRIVE PICK UP AND DROP OFF AT ST. MICHAEL-ONN SEA PROCEED MARINE DRIVE RE1 TOWARDS SHELL Y BEACH, STOP AND DROP OGF AT ST. MICHAEL-ONN SEA PROCEED MARINE DRIVE PICK UP AND DROP OFF AT OLD MCEDINALDS FARMS, STOP AND DROP OFF AT DORT SHEPSTONE TECHNIKON PROCEED WITH MARINE DRIVE PICK UP AND DROP OFF AT OLD MCEDINALDS FARMS, STOP AND DROP OFF T PORT SHEPSTONE TECHNIKON PROCEED WITH MARINE DRIVE PICK UP AND DROP OFF AT MUNSTER PROCEED AND RUNCERS TORE TAXI RANK SAME ROUTE BACK. 2206FG22067A00194261 - PORT EDWARD TO PORT SHEPSTONE TAXI RANK DRIVE TOWARDS SAN LAWRER PICK UP AND DROP OFF AT MANABA BUSK. 2206FG22067A00194261 - PORT EDWARD TO PORT SHEPSTONE FROM PORT EDWARD TAXI RANK TURN RIGHT TO THE ROBOT, AT THE ROBOT TURN RIG	12.5	2206EV2206EZ0	0194264 - MVUTSHINI TO MARGATE.			
 FROM MARGATE TAXI RANK TURN LEFT IN R61 MARINE DRIVE PROCEED ON THE R61 TOWARDS RAMSGATE, USE OLD RAMSGATE ROAD - ROAD A' SOUTHBROOM. TURN RIGHT INTO BUSHY VALE NO.1 PROCEED ON GRAVEL ROAD COME OUT AT BUSHY VALE NO.1 BAST - MARINA BEACH, PICK UP ANG MARINA PHATHWA HIGH SCHOOL, TURN OFT ON TOLL ROAD, TURN RIGHT AT ALFORD AVENUE, TURN LEFT IN R61 MARINE DRIVE TURN RIGHT INTO EMVOYENI TAXI RANK. 12.7 2206FG21008510055171 - PORT EDWARD TO PORT SHEPSTONE FROM TAXI RANK. TURN RIGHT IN MARINE DRIVE - R61, PROCEED WITH MARINE DRIVE TOWARDS SHELLEY BEACH, MANABA PICK UP ON MARINE DRIVE - VONGO BUS STOP UVONGO - MARINE DRIVE PICK UP AND DROP OFF ATST. MICHAEL-ON-SEA PROCEED MARINE DRIVE R61 TOWARDS SHELLY BEACH, STOP AT ABRIE SPIES MARINE DRIVE AT PICK UP AND DROP OFF ATST. MICHAEL-ON-SEA PROCEED MARINE DRIVE R61 TOWARDS SHELLY BEACH, STOP AT ABRIE SPIES MARINE DRIVE AT PICK UP AND DROP OFF ATST. MICHAEL-ON-SEA PROCEED MARINE DRIVE R61 TOWARDS SHELLY BEACH, STOP AT ABRIE SPIES MARINE DRIVE AT PICK UP AND DROP OFF ATST. MICHAEL-ON-SEA PROCEED MARINE DRIVE R61 TOWARDS SHELLY BEACH, STOP AT ABRIE SPIES MARINE DRIVE AT PICK UP AND DROP OFF AT OLD MCDDAALDS FAM, STOP AND DROP OFF AT PORT STHEPSTONE TECHNIKON PROCEED WITH MARINE DRIVE-PICK UP AND DROP OFF AT OLD MCDDAALDS FAM, STOP AND DROP OFF AT PORT STHEPSTONE TECHNIKON PROCEED WITH ME R61 - TURN RIGHT TO UARRY ROAD INTERSECTION, TURN LEFT IN RYDER STREET ACROSS NELSON MANDELA DRIVE INTO PORT SHEPSTONE TAXI RANK SAME ROUTE BACK. 2206FG22067A00194261 - PORT EDWARD TO PORT SHEPSTONE FROM PORT EDWARD TAXI RANK TURN RIGHT TO THE ROBOT, AT THE ROBOT TURN LEFT TO R61 AND PROCEED WITH R61 TOWARDS SAN LAMEER PICK UP AND DROP OFF AND PROCEED TOWARDS SAN LAMEER PICK UP AND DROP OFF AND PROCEED TOWARDS SAN LAMEER PICK UP AND DROP OFF AND PROCEED TOWARDS SAN LAMEER PICK UP AND DROP OFF AND PROCEED TOWARDS SAN LAMEER PICK UP AND DROP OFF AND PROCEED TOWARDS SAN LAMEER PICK UP AND DROP OFF AND PROCEED TOWARDS SAN LAMEER PIC		D1091 AT BANG RIGHT INTO FAS	UNI STORE PICK UP BANGUNI STORE, PF SCADALE ROAD TO RAMSGATE PICK UP (ROCEED THEN TURN LEF	T INTO GRAVEL ROAI TE TURN LEFT WITH F	D OATLANDS TOWARDS GAMALAKHE, TURN
 FROM TAXI RANK TURN RIGHT IN MARINE DRIVE - R61, PROCEED WITH MARINE DRIVE TOWARDS SHELLEY BEACH, MANABA PICK UP ON MARINE DRIVE - GOLDEN MOON, DROP OFF IN MARINE DRIVE - VVONGO BUS STOP UVONGO - MARINE DRIVE PICK UP AND DROP OFF AT ST. MICHAEL-ON-SEA PROCEED MARINE DRIVE R61 TOWARDS SHELLY BEACH, STOP AT ABRIE SPIES MARINE DRIVE AT PICK UP AND DROP OFF AT OLD MICHAEL-ON-SEA PROCEED MARINE DRIVE, STOP AND DROP OFF AT PORT SHEPSTONE TECHNIKON PROCEED WITH MARINE DRIVE, PICK UP AND DROP OFF AT OLD MICDONALDS FARM, STOP AND DROP OFF AT PORT SHEPSTONE TECHNIKON PROCEED WITH THE R61 - TURN RIGHT AT QUARRY ROAD INTERSECTION, TURN LEFT IN BAZELY ROAD, TURN LEFT IN CONNER STREET, TURN RIGHT IN MCARTHUR STREET, TURN RIGHT IN DENNIS SHEPSTONE, TURN LEFT IN RATE, STREET ACROSS NELSON MANDELA DRIVE INTO PORT SHEPSTONE TAXI RANK SAME ROUTE BACK. 2206FG22067A00194261 - PORT EDWARD TO PORT SHEPSTONE FROM PORT EDWARD TAXI RANK TURN RIGHT TO THE ROBOT, AT THE ROBOT TURN LEFT TO R61 AND PROCEED WITH R61 TOWARDS MUNSTER PICK UP AND DROP OFF AT MUNSTER, PROCEED TO TRAFALGAR PICK UP AND DROP OFF AND PROCEED TOWARDS SAN LAMEER PICK UP AND DROP OFF AT MANABA BUS STOP PICK UP AND DROP. PROCEED WITH R61, TURN LEFT TO ALFORD ROAD AND TURN RIGHT WITH ALFORD TO R620, PROCEED WITH R620 MARINE DRIVE TO MANABA PICK UP AND DROP OFF AT MANABA BUS STOP PICK UP AND DROP. PROCEED WITH MARINE DRIVE UVONGO PICK UP AND DROP OFF, UVONGO BUS STOP, PROCEED WITH MARINE DRIVE TOWARDAS MUD DROP OFF AT ST MICHAELS, PROCEED TO SHELLY BEACH STOP AT ABRIE SPICK UP AND DROP OFF, PROCEED TO ST MICHAELS PICK UP AND DROP OFF AT MARABA BU STOP PICK UP AND DROP OFF, AT ST MICHAELS, PROCEED WITH MARINE DRIVE UVONGO PICK UP AND DROP OFF, UVONGO BUS STOP, PROCEED WITH MARINE DRIVE TOWARDAS MU DRADD OFF, PROCEED WITH MARINE DRIVE TOWARDAS MU STOP, PROCEED WITH MARINE DRIVE ON DAND DROP OFF AT TARALAGAR PROCEED WITH MARINE DRIVE TOWARDS MC DONALDS FARM STOP AND DROP OFF PORT SHEPSTONE TECHNIKON PROCEED WITH R61 TURN RIGHT TO QUARRY	12.6	FROM MARGAT SOUTHBROOM, AT GCILIMA PH/ RAMSGATE, TA	E TAXI RANK TURN LEFT IN R61 MARINE TURN RIGHT INTO BUSHY VALE NO.1 PR ATHWA HIGH SCHOOL, TURN ON THE R10 KE RAMSGATE TURN OFF ON TOLL ROAD	DRIVE PROCEED ON THE OCEED ON GRAVEL ROAI)2MARINA BEACH, PICK A	D COME OUT AT BUS ND DROP OFF ZONE	HY VALE NO.3 D337 - MARINA BEACH, PICK UP AT SOUTHBROOM, TURN LEFT ON THE R102 TO
 DRIVE - GOLDEN MOON, DROP OFF IN MARINE DRIVE - UVONGO BUS STOP UVONGO - MARINE DRIVE PICK UP AND DROP OFF AT ST. MICHAEL-ON-SEA PROCEED MARINE DRIVE R61 TOWARDS SHELLY BEACH, STOP AT ABRIE SPIES MARINE DRIVE AT PICK UP AND DROP OFF AT OLD WITH MARINE DRIVE, STOP AND DROP OFF AT PORT SHEPSTONE TECHNIKON PROCEED WITH MARINE DRIVE.PICK UP AND DROP OFF AT OLD MCDONALDS FARM, STOP AND DROP OFF AT PORT SHEPSTONE TECHNIKON PROCEED WITH MARINE DRIVE.PICK UP AND DROP OFF AT DLD MCDONALDS FARM, STOP AND DROP OFF AT PORT SHEPSTONE TECHNIKON PROCEED WITH THE R61 - TURN RIGHT AT QUARRY ROAD INTERSECTION, TURN LEFT IN RYDERS STREET ACROSS NELSON MANDELA DRIVE INTO PORT SHEPSTONE TAXI RANK SAME ROUTE BACK. 2206FG22067A00194261 - PORT EDWARD TO PORT SHEPSTONE FROM PORT EDWARD TAXI RANK TURN RIGHT TO THE ROBOT, AT THE ROBOT TURN LEFT TO R61 AND PROCEED WITH R61 TOWARDS MUNSTER PICK UP AND DROP OFF AT MUNSTER, PROCEED TO TRAFALGAR PICK UP AND DROP OFF AND PROCEED TOWARDS SAN LAMEER PICK UP AND DROP OFF AT MUNSTER, PROCEED TO TRAFALGAR PICK UP AND DROP OFF AND PROCEED TOWARDS SAN LAMEER PICK UP AND DROP OFF AND PROCEED TO MARBA BLOS STOP, PICK UP AND DROP, OFF AT MANABA BU STOP, PROCEED WITH MR61, TURN LEFT TO AALBA PICK UP AND DROP OFF AT MANABA BU STOP, PROCEED WITH MARINE DRIVE UVONGO PICK UP AND DROP OFF. UVONGO BUS STOP, PROCEED TO STRAIGHT WITH R61, TURN LEFT TO AALBA PICK UP AND DROP OFF AT MANABA BU STOP, PROCEED WITH MARINE DRIVE UVONGO PICK UP AND DROP OFF. UVONGO BUS STOP, PROCEED WITH MARINE DRIVE UVONGO PICK UP AND DROP OFF. UVONGO BUS STOP, PROCEED WITH MARINE DRIVE UVONGO PICK UP AND DROP OFF. JUNDABA PICK UP AND DROP OFF AT MANABA BU STOP, PROCEED WITH MARINE DRIVE UVONGO PICK UP AND DROP OFF. JUNDABA PICK UP AND DROP OFF AT MANABA BU STOP, PROCEED WITH MARINE DRIVE TOWARDS MC DONALDS FARM STOP AND DROP OFF PORT SHEPSTONE TECHNIKON PROCEED WITH R61 TURN RIGHT AT QUARRY ROAD INTERSECTION TURN LEFT IN TO CORNNER ROAD TURN RIGHT IN CARTHUR STREET TURN RIGHT AT QUARRY ROAD INTER	12.7	2206FG21008S1	0055171 - PORT EDWARD TO PORT SHEP	STONE		
 FROM PORT EDWARD TAXI RANK TURN RIGHT TO THE ROBOT, AT THE ROBOT TURN LEFT TO R61 AND PROCEED WITH R61 TOWARDS MUNSTER PICK UP AND DROP OFF AT MUNSTER, PROCEED TO TRAFALGAR PICK UP AND DROP OFF AND PROCEED TOWARDS SAN LAMEER PICK UP AND DROP OFF AND PROCEED TOWARDS SAN LAMEER PICK UP AND DROP OFF AND PROCEED TOWARDS SAN LAMEER PICK UP AND DROP OFF AND PROCEED TOWARDS SAN LAMEER PICK UP AND DROP OFF AND PROCEED TOWARDS SAN LAMEER PICK UP AND DROP OFF AND PROCEED WITH ALFORD TO R620, PROCEED WITH R61 TURN LEFT TO ALFORD ROAD AND TURN RIGHT WITH ALFORD TO R620, PROCEED WITH R620 MARINE DRIVE TO MANBA PICK UP AND DROP OFF AT MANABA BU STOP, PROCEED WITH MARINE DRIVE UVONGO PICK UP AND DROP OFF UVONGO BUS STOP, PROCEED WITH MARINE DRIVE TOWARDS MC DONALDS FARM STOP AND DROP OFF PORT SHEPSTONE TECHNIKON PROCEED WITH R61 TURN RIGHT AT QUARRY ROAD INTERSECTION TURN LEFT IN BAZLEY ROAD TURN LEFT INTO CORNNER ROAD TURN RIGHT IN MC ARTHUR STREET TURN RIGHT IN DENNIS SHEPSTONE TURN LEFT IN RYDER STREET ACROSS NELSON MANDELA INTO PORT SHEPSTONE TAXI RANK SAME ROUTE BACK TO PORT EDWARD. (CHANGE OF STARTING POINT) AS PER THE DECISION OF THE BOARD. 12.9 2206FG2206EZ00055162 - MARGATE TO PORT EDWARD FROM MARGATE TAXI RANK TURN LEFT TO MARINE DRIVE, PICK UP AT VILLA DEL SOL, TURN RIGHT ALFORD AVENUE 61 - TURN LEFT R61 TOLL ROAD, PROCEED WITH TOLL THROUGH SOUTHBHROOM,PICK UP AND DROP OFF SOUTHBROOM,PROCEED ALONG R620 TOWARDS PORT EDWARD,PICK UP AND DROP OFF AT MUNSTER,PROCEED ON THE R620 TOWARDS GROT TURN AND DROP OFF AT SAN LAMEER,PROCEED ON THE R620 TOWARDS PICK UP AND DROP OFF AT TRAFALGAR PICK AND DROP OFF AT TRAFALGAR PROCEED TURN 		DRIVE - GOLDEN MOON, DROP OFF IN MARINE DRIVE - UVONGO BUS STOP UVONGO - MARINE DRIVE PICK UP AND DROP OFF AT ST. MICHAEL-ON- SEA PROCEED MARINE DRIVE R61 TOWARDS SHELLY BEACH, STOP AT ABRIE SPIES MARINE DRIVE AT PICK UP AND DROP OFF ZONE PROCEED WITH MARINE DRIVE, STOP AND PICK UP IN MARINE DRIVE (OLD DRIVE-IN), PROCEED WITH MARINE DRIVE-PICK UP AND DROP OFF AT OLD MCDONALDS FARM, STOP AND DROP OFF AT PORT SHEPSTORE TECHNIKON PROCEED WITH THE R61 - TURN RIGHT AT QUARRY ROAD INTERSECTION, TURN LEFT IN BAZELY ROAD, TURN LEFT IN CONNER STREET, TURN RIGHT IN MCARTHUR STREET, TURN RIGHT IN DENNIS				
 PICK UP AND DROP OFF AT MUNSTER, PROCEED TO TRAFALGAR PICK UP AND DROP OFF AND PROCEED TOWARDS SAN LAMEER PICK UP AND DROP OFF MARINA BEACH PROCEED TOWARDS SOUTHBROOM BUS STOP PICK UP AND DROP. PROCEED STRAIGHT WITH R61, TURN LEFT TO ALFORD ROAD AND TURN RIGHT WITH ALFORD TO R620, PROCEED WITH R620 MARINE DRIVE TO MANABA PICK UP AND DROP OFF AT MANABA BU STOP, PROCEED WITH MARINE DRIVE UVONGO PICK UP AND DROP OFF UVONGO BUS STOP, PROCEED TO ST MICHAELS PICK UP AND DROP OFF AT ST MICHAELS, PROCEED TO SHELLY BEACH STOP AT ABRI SPIES PICK UP AND DROP OFF, PROCEED WITH MARINE DRIVE TOWARDS MC DONALDS FARM STOP AND DROP OFF PORT SHEPSTONE TECHNIKON PROCEED WITH R61TURN RIGHT AT QUARRY ROAD INTERSECTION TURN LEFT IN BAZLEY ROAD TURN LEFT INTO CORNNER ROAD TURN RIGHT IN MC ARTHUR STREET TURN RIGHT IN DENNIS SHEPSTONE TURN LEFT IN RYDER STREET ACROSS NELSON MANDELA INTO PORT SHEPSTONE TAXI RANK SAME ROUTE BACK TO PORT EDWARD. (CHANGE OF STARTING POINT) AS PER THE DECISION OF THE BOARD. 12.9 2206FG2206EZ00055162 - MARGATE TO PORT EDWARD FROM MARGATE TAXI RANK TURN LEFT TO MARINE DRIVE, PICK UP AT VILLA DEL SOL, TURN RIGHT ALFORD AVENUE 61 - TURN LEFT R61 TOLL ROAD, PROCEED WITH TOLL THROUGH SOUTHBHROOM, PICK UP AND DROP OFF SOUTHBROM, PROCEED ALONG R620 TOWARDS PORT EDWARD, PICK UP AND DROPOFF AT SAN LAMEER, PROCEED ON THE R620 TOWARDS TRAFALGAR, PICK AND DROP OFF AT IZAGAR PROCEED UTH R620 TOWARDS MUNSTER, PICK UP AND LOROP OFF AT MUNSTER, PROCEED ON THE R620 PICK UP AND DROP OFF AT TRAFALGAR PROCEED TURN R00 PFF AT DAND DROP OFF AT MUNSTER, PROCEED ON THE R620 PICK UP AND DROP OFF AT TRAFALGAR PROCEED TURN R00 PFF AT DAND DROP OFF AT MUNSTER, PROCEED ON THE R620 PICK UP AND DROP OFF AT TIZINGOLWENI TURN 	12.8	2206FG22067A0	0194261 - PORT EDWARD TO PORT SHEP	STONE		
FROM MARGATE TAXI RANK TURN LEFT TO MARINE DRIVE, PICK UP AT VILLA DEL SOL, TURN RIGHT ALFORD AVENUE 61 - TURN LEFT R61 TOLL ROAD, PROCEED WITH TOLL THROUGH SOUTHBHROOM, PICK UP AND DROP OFF SOUTHBROOM, PROCEED ALONG R620 TOWARDS PORT EDWARD, PICK UP AND DROPOFF AT SAN LAMEER, PROCEED ON THE R620 TOWARDS TRAFALGAR, PICK AND DROP OFF AT TRAFALGAR PROCEED THE R620 TOWARDS MUNSTER, PICK UP AND DROP OFF AT MUNSTER, PROCEED ON THE R620 PICK UP AND DROP OFF AT IZINGOLWENI TURN		PICK UP AND DROP OFF AT MUNSTER, PROCEED TO TRAFALGAR PICK UP AND DROP OFF AND PROCEED TOWARDS SAN LAMEER PICK UP AND DROP OFF MARINA BEACH PROCEED TOWARDS SOUTHBROOM BUS STOP PICK UP AND DROP. PROCEED STRAIGHT WITH R61, TURN LEFT TO ALFORD ROAD AND TURN RIGHT WITH ALFORD TO R620, PROCEED WITH R620 MARINE DRIVE TO MANABA PICK UP AND DROP OFF AT MANABA BUS STOP, PROCEED WITH MARINE DRIVE UVONGO PICK UP AND DROP OFF VVONGO BUS STOP, PROCEED TO ST MICHAELS PICK UP AND DROP OFF AT ST MICHAELS, PROCEED TO SHELLY BEACH STOP AT ABRI SPIES PICK UP AND DROP OFF, PROCEED TO ST MICHAELS PICK UP AND DROP OFF DONALDS FARM STOP AND DROP OFF PORT SHEPSTONE TECHNIKON PROCEED WITH R61TURN RIGHT AT QUARRY ROAD INTERSECTION TURN LEFT IN BAZLEY ROAD TURN LEFT INTO CORNNER ROAD TURN RIGHT IN MC ARTHUR STREET TURN RIGHT IN DENNIS SHEPSTONE TURN LEFT IN RYDER STREET ACROSS NELSON MANDELA INTO PORT SHEPSTONE TAX RANK SAME ROUTE BACK TO PORT EDWARD.(CHANGE OF STARTING				
ROAD, PROCEED WITH TOLL THROUGH SOUTHBHROOM, PICK UP AND DROP OFF SOUTHBROOM, PROCEED ALONG R820 TOWARDS PORT EDWARD, PICK UP AND DROPOFF AT SAN LAMEER, PROCEED ON THE R620 TOWARDS TRAFALGAR, PICK AND DROP OFF AT TRAFALGAR PROCEED THE R620 TOWARDS MUNSTER, PICK UP AND DROP OFF AT MUNSTER, PROCEED ON THE R620 PICK UP AND DROP OFF AT IZINGOLWENI TURN	12.9	2206FG2206EZ0	0055162 - MARGATE TO PORT EDWARD			
		ROAD,PROCEER EDWARD,PICK U THE R620 TOWA	D WITH TOLL THROUGH SOUTHBHROOM JP AND DROPOFF AT SAN LAMEER,PROO ARDS MUNSTER,PICK UP AND DROP OFF	PICK UP AND DROP OFF EED ON THE R620 TOWA AT MUNSTER, PROCEED	SOUTHBROOM,PROC RDS TRAFALGAR,PIC ON THE R620 PICK U	CEED ALONG R620 TOWARDS PORT CK AND DROP OFF AT TRAFALGAR PROCEED ON

				0 A 7 E T T E
M		transport		GAZETTE
4		Department:		LGKZNG46-2023-FEB
- 5		Transport		REGION: ALL
	SAU	Province of KwaZulu-Na	atal	REGION. ALL
12.10	2206FG2206FK0	0055163 - 2. PORT EDWARD /IZING	OLWENI/BRAEMER/MARGATE ROUTE.	
	IZINGOLWENI, T ROAD- ENKOME PROCEED TO B	URN RIGHT - GRAVEL ROAD BRAE NI TOWARDS NZIMANDE, PROCEE	MAR/ NZIMANDE ROAD, ENKONENI STORE ED ALONG PASS ENTABENI SCHOOL, PROC AD TOWARDS PORT EDWARD PROCEED P/	ROCEED ALONG BRAEMAR ROAD TOWARDS -DROP OFF AND PICK UP, PROCEED ALONG GRAVEL :EED SOMBISI STORE, TURN LEFT D861 TO WOZA AST TONGASI SCHOOL, TONGASI TAXI RANK,BALUNA
12.11	FROM PORT ED BEACH, TURN L TURN RIGHT IN	EFT TOWARDS IZINGOLWENI, NZIN TO IZINGOLWENI GRAVEL ROAD PA	TO MAIN ROAD ROBOTS PROCEED R61 TO MAKWE ROAD - TAR ROAD PROCEED TO TH	LL TOWARDS MARGATE, PROCEED R61 PAST PALM HE OLD MUNSTER ROAD – MUNSTER SHOPPING CENTRE, FF AT GATE STORE, TONGASI ROAD D1097,TURN RIGHT RD TAXI RANK.
12.12	2206FG2206LS1	0055170 - 8. LAMONT ROUTE - MAF	RGATE.	
	PICK AND DROF STOP - STOP OF	OFF, MTHOMBOTHI SCHOOL STO FF AND PICK UP - DIP TANK, TURN	PPING ZONE PROCEED ALONG TO LUDIMO OFF TO SERVICE ROAD NQMWEMABALA, 1	DL PROCEED ALONG D1091 GRAVEL ROAD, DLAMINI STOP ILA CLINIC – PICK AND DROP OFF ZONE, LAMONG BIG TURN RIGHT TOWARDS SUNDUZA ROAD PROCEED HE SAME ROUTE BACK TO MARGATE TAXI RANK AND
12.13	2206FG220BGG	00194259 - PORT EDWARD TO WO2	ZA / NZIMAKWE ROUTE.	
	TURN LEFT TOV	VARDS IZINGOLWENI. NZIMAKWE F ENI GRAVEL ROAD PASS JERICHO	ROAD TARR ROAD, PROCEED TO MUNST	L TOWARDS MARGATE, PROCEED R61 PALM BEACH, ER ROAD ?MUNSTER SHOPPING CENTRE, TURN RIGHT STORE, THONGASI ROAD D1097, TURN RIGHT D0861- XI RANK.
12.14	2206FG220BGG	00194260 - PORT EDWARD - XOLO/	GCILIMA ROUTE	
	ROAD, TURN RIG ROAD, PROCEE DROP OFF AND	GHT PENDUKA TOWARDS GCILIMA D PASS JABULANI STORE D1095 G PICK UP, TURN LEFT TO D1092 NK	AND MARGATE TAXI RANK, PROCEED WIT	ROUTE TRIBAL AREA, PORT EDWARD/ IZINGOLWENI TARR TH GRAVEL ROAD PENDUKA MANZAMHLOPHE GRAVEL OCEED ALONG TOWARDS GCILIMA, KWA MKHIZE STORE ? NUTHUTHUKA TAXI RANK, TURN RIGHT OKHUSHWINI NCK.
12.15	220BGG2206EZ0	00194262 - PORT EDWARD TO MAR	GATE.	
	PICK UP AND DF DROP OFF MAR	ROP OFF AT MUNSTER, PROCEED	TO TRAFALGAR PICK UP AND DROP OFF A SOUTHBROOM BUS STOP PICK UP AND DR	TO R61 AND PROCEED WITH R61 TOWARDS MUNSTER IND PROCEED TOWARDS SAN LAMEER PICK UP AND IOP OFF, PROCEED STRAIGHT WITH R61, TURN LEFT TO I TAXI RANK, SAME ROUTE BACK TO THE RANK.
12.16	220BGG2206FG	00194258 - PORT EDWARD / BRAEN	MAR/IZINGOLWENI/ MARGATE ROUTE	
	IZINGOLWENI, T ROAD – ENKONI PROCEED TO BI BALULA ROAD,	URN RIGHT- GRAVEL ROAD BREA ENI TOWARDS NZIMAKWE, PROCE HAMBULA TAXI RANK, THONGASI F TURN RIGHT TOWARDS PORT EDV	MER /NZIMAKWE ROAD, ENKONENI STORE EED ALONG, PASS ENTABENI SCHOOL, PR(ROAD TOWARDS PORT EDWARD, PROCEEI VARD TAXI RANK, SAME ROUTINE BACK.	IER ROAD. PROCEED ALONG BREAMER ROAD TOWARDS - DROP OFF AND PICK UP, PROCEED ALONG GRAVEL DCEED SOMPISI STORE, TURN LEFT D861 TO WOZA, D PASS THONGASI SCHOOL, THONGASI TAXI RANK,
12.17	FROM WOZA NK ALONG D0861 T RIGHT INTO R61	URN LEFT P69 DROP OFF KWAMH	TO WOZA PICK AND DROP OFF KWANDELU AMBULA, TURN RIGHT D1097, PROCEED AL	I, PROCEED TO MSINSINI PICK AND DROP OFF, PROCEED .ONG PICK AND DROP AT THONGATHI BUS STOP, TURN WARD AT THE ROBOT TURN RIGHT TO IZINGOLWENI AND

		transport Department: Transport Province of KwaZulu-Natal		GAZETTE LGKZNG46-2023-FEB REGION: ALL	
1)	Application Num	nber: APP0150726	2)	Gazette Number: LGKZNG46-2023-FEB	
3)	Applicant: TE M ID NO. 62062503 Association: NO		4)	Applicant Address: P.O BOX 436 NQUTHU 3135	
5)	Existing Licence ID NO. NOT APP	e Holder: NOT APPLICABLE PLICABLE	6)	Existing Licence Holder Address: NOT APPLICABLE	
7)	Type of applicat	ion: NEW OPERATING LICENCE	8)	Operating Licence Number: NOTAVAILABLE	
9)	Vehicle Type: M	INIBUS	10)	1 X 15 (SEATED) + 0 (STANDING)	
11)	Region: UMZIN				
12.1		0047658 - NQUTHU TO DUNDEE			
		TAXI RANK, INTO P36/2 INTO R68, LEFT INTO R UTHU ALONG THE FORWARD ROUTE IN REVER		REET, RIGHT INTO SMITH STREET INTO DUNDEE TAXI RANK AND	
12.2	FROM NQUTHU	0047664 - NQUTU TO QHUDENI TAXI RANK INTO AND ALONG R68 AND AND TL VARD ROUTE IN REVERSE.	JRN RIGHT INTO P16/	3 TO P32 KWABALOYI QHUDENI AND RETURN TO NQUTHU WITH	
12.3	2207GY2207GY00047665 - SIBONGILE TO NQUTU FROM SIBONGILE ALONG L1993 INTO R68 AND PROCEED INTO NQUTHU TAXI RANK AND RETURN.				
12.4	2207GY2207GY00047666 - MABULULWANE TO NQUTU FROM MABULULWANE SUB TAXI RANK INTO AND ALONG D1297 INTO R68 AND PROCEED TO NQUTHU TAXI RANK AND RETURN.				
12.5	2207GY2207GY00047672 - ZICOLE TO NQUTU FROM KWAMBATHA TRADING STORE INTO AND ALONG D1347, RIGHT INTO P54 AND PROCEED TO NQUTHU TAXI RANK AND RETURN ALONG THE FORWARD ROUTE IN REVERSE.				
12.6	2207GY2207GY00047673 - ST. AUGUSTINE TO NQUTU FROM AUGUSTINE'S SCHOOL INTO AND ALONG D1361,RIGHT INTO R68 AND PROCEED TO NQUTHU TAXI RANK AND RETURN ALONG THE FORWARD ROUTE IN RESERVE.				
12.7		0047674 - SILUTSHANA TO NQUTU ANA SUB RANK INTO AND ALONG R68 TO NQUT	THU TAXI RANK AND F	RETURN ALONG THE FORWARD ROUTE IN RESERVE	
2.8	2207GY2207GY00047675 - HLATHI DAM TO NQUTU FROM HLATHI DAM SUB RANK INTO AND ALONG R68 TO NQUTHU TAXI RANK AND RETURN ALONG THE FORWARD ROUTE IN RESERVE.				
12.9	2207GY2207GY200047676 - ISANDLWANA TO NQUTHU FROM ISANDLWANA SUB RANK INTO AND ALONG P58,TURN LEFT INTO R68 AND PROCEED TO NQUTHU TAXI RANK AND RETURN ALONG THE FORWARD ROUTE IN REVERSE.				
12.10			INTO R68 AND PROC	EED TO NQUTHU TAXI RANK AND RETURN ALONG THE FORWARE	
12.11		0050375 - MABULULWANE TO NQUTU WANE SUB TAXI RANK INTO AND ALONG D129	7 INTO R68 AND PRO	CEED TO NQUTHU TAXI RANK AND RETURN.	
12.12		0050409 - HLAZAKAZI TO NQUTHO ZI SUB TAXI RANK INTO AND ALONG D1362, IN	TO R68 AND PROCEE	D TO NQUTHU TAXI RANK AND RETURN.	
12.13		0050410 - MBOKODWENI TO NQUTU WE TO NQUTHU INTO AND ALONG L1992, INTO	R68 PROCEED TO NO	QUTHU TAXI RANK AND RETURN.	
12.14		0050411 - GRACE SUB TO NQUTU UB RANK INTO AND ALONG P53 TO NQUTHU T/	AXI RANK AND RETU	RN.	
12.15		0050412 - GRACE SUB TO NZIMANDE UB RANK, INTO AND ALONG P54, INTO R34, RIG	GHT INTO P251 AND P	ROCEED TO NZIMANDE MINE AND RETURN.	
12.16		0050413 - GRACE SUB TO NZIMANDE UB RANK, INTO AND ALONG P54, INTO R34, RIG	GHT INTO P251 AND P	ROCEED TO NZIMANDE MINE AND RETURN.	
12.17		0050414 - GRACE SUB TO MONDLO UB RANK TO MONDLO ALONG P411 AND RETU	RN.		
12.18	FROM GRACE S	0050415 - GRACE SUB TO DUNDEE UB RANK TO DUNDEE, INTO AND ALONG P54, L HE DUNDEE TAXI RANK AND RETURN.	EFT INTO AND ALON	G P34-2, INTO P33 INTO VICTORIA STREET, RIGHT INTO SMITH	
12.19			RIGHT INTO AND ALC	NG P34-2, INTO KERK -CHURCH STREET, TO THE VRYHEID TAXI	
12.20		0050418 - GRACE SUB TO UTRECHT UB TAXI RANK, INTO AND ALONG P54, INTO R3	4 (P41), AND PROCEE	ED TO UTRECHT, LEFT INTO UTRECHT TAXI RANK AND RETURN.	
12.21	FROM NQUTHU	0047659 - NQUTU TO NONDWENI TAXI RANK TO NONDWENI TAXI RANK ALONG I G DOWN PASSENGERS EN ROUTE.	MAIN ROAD (P36-2 AN	ID RETURN ALONG THE FORWARD ROUTE IN REVERSE.(PICKING	
12.22	FROM NQUTHU	0047669 - NQUTHU TO EMONDLO TO EMONDLO TAXI RANK ALONG P54,TURN OF FURN ALONG THE FORWARD ROUTE IN REVER		SSING WHICH BECOMES R9 PICKING UP AND DROPPING OFF EN	
12.23	FROM NONDWE	047660 - NONDWENI TO VRYHEID NI INTO ALONG P63-2,LEFT INTO R48(P59-4) AN ED INTO AND ALONG EAST STREET,LEFT INTO		NDLO - VRYHEID ROAD CROSSING WHICH IS R17, TURN LEFT INTO ND TURN LEFT INTO VRYHEID TAXI RANK AND RETURN ALONG	

		transport Department: Transport Province of KwaZulu-Natal		GAZETTE LGKZNG46-2023-FEB REGION: ALL	
1)	Application Nun	nber: APP0150729	2)	Gazette Number: LGKZNG46-2023-FEB	
3)	Applicant: HE S ID NO. 77040859 Association: NG		4)	Applicant Address: P.O.BOX 436 NQUTHU KWAZULU NATAL	
5)	Existing Licence ID NO. NOT APP	9 Holder: NOT APPLICABLE PLICABLE	6)	3135 Existing Licence Holder Address: NOT APPLICABLE	
7)	Type of applicat	ion: NEW OPERATING LICENCE	8)	Operating Licence Number: NOTAVAILABLE	
9)	Vehicle Type: M		10)	1 X 15 (SEATED) + 0 (STANDING)	
11) 12.1	Region: UMZIN	0047658 - NQUTHU TO DUNDEE			
12.1	FROM NQUTHU	TAXI RANK, INTO P36/2 INTO R68, LEFT INTO R33 II	NTO VICTORIA ST	REET, RIGHT INTO SMITH STREET INTO DUNDEE TAXI RANK AND	
12.2		UTHU ALONG THE FORWARD ROUTE IN REVERSE. 0047664 - NQUTU TO QHUDENI			
	FROM NQUTHU		RIGHT INTO P16/	3 TO P32 KWABALOYI QHUDENI AND RETURN TO NQUTHU WITH	
12.3		0047665 - SIBONGILE TO NQUTU E ALONG L1993 INTO R68 AND PROCEED INTO NQ	UTHU TAXI RANK	AND RETURN.	
12.4		0047666 - MABULULWANE TO NQUTU WANE SUB TAXI RANK INTO AND ALONG D1297 IN	TO R68 AND PRO	CEED TO NQUTHU TAXI RANK AND RETURN.	
12.5	2207GY2207GY00047672 - ZICOLE TO NQUTU FROM KWAMBATHA TRADING STORE INTO AND ALONG D1347, RIGHT INTO P54 AND PROCEED TO NQUTHU TAXI RANK AND RETURN ALONG THE FORWARD ROUTE IN REVERSE.				
12.6	2207GY2207GY00047673 - ST. AUGUSTINE TO NQUTU FROM AUGUSTINE'S SCHOOL INTO AND ALONG D1361,RIGHT INTO R68 AND PROCEED TO NQUTHU TAXI RANK AND RETURN ALONG THE FORWARD ROUTE IN RESERVE.				
12.7	2207GY2207GY00047674 - SILUTSHANA TO NQUTU FROM SILUTSHANA SUB RANK INTO AND ALONG R68 TO NQUTHU TAXI RANK AND RETURN ALONG THE FORWARD ROUTE IN RESERVE				
12.8		0047675 - HLATHI DAM TO NQUTU AM SUB RANK INTO AND ALONG R68 TO NQUTHU ⁻	TAXI RANK AND F	RETURN ALONG THE FORWARD ROUTE IN RESERVE.	
12.9			INTO R68 AND PF	ROCEED TO NQUTHU TAXI RANK AND RETURN ALONG THE	
12.10			D R68 AND PROC	EED TO NQUTHU TAXI RANK AND RETURN ALONG THE FORWARD	
12.11		0050375 - MABULULWANE TO NQUTU .WANE SUB TAXI RANK INTO AND ALONG D1297 IN	TO R68 AND PRO	CEED TO NQUTHU TAXI RANK AND RETURN.	
12.12		0050409 - HLAZAKAZI TO NQUTHO ZI SUB TAXI RANK INTO AND ALONG D1362, INTO F	868 AND PROCEE	D TO NQUTHU TAXI RANK AND RETURN.	
12.13		0050410 - MBOKODWENI TO NQUTU WE TO NQUTHU INTO AND ALONG L1992, INTO R68	PROCEED TO N	QUTHU TAXI RANK AND RETURN.	
12.14	2207GY2207GY0	0050411 - GRACE SUB TO NQUTU UB RANK INTO AND ALONG P53 TO NQUTHU TAXI F			
12.15	2207GY2207GY0	0050412 - GRACE SUB TO NZIMANDE UB RANK, INTO AND ALONG P54, INTO R34, RIGHT			
12.16		0050413 - GRACE SUB TO NZIMANDE UB RANK, INTO AND ALONG P54, INTO R34, RIGHT	INTO P251 AND F	PROCEED TO NZIMANDE MINE AND RETURN.	
12.17		0050414 - GRACE SUB TO MONDLO UB RANK TO MONDLO ALONG P411 AND RETURN.			
12.18	FROM GRACE S	0050415 - GRACE SUB TO DUNDEE UB RANK TO DUNDEE, INTO AND ALONG P54, LEFT HE DUNDEE TAXI RANK AND RETURN.	INTO AND ALON	IG P34-2, INTO P33 INTO VICTORIA STREET, RIGHT INTO SMITH	
12.19			HT INTO AND ALC	ING P34-2, INTO KERK -CHURCH STREET, TO THE VRYHEID TAXI	
12.20		0050418 - GRACE SUB TO UTRECHT UB TAXI RANK, INTO AND ALONG P54, INTO R34 (P4	41), AND PROCEE	ED TO UTRECHT, LEFT INTO UTRECHT TAXI RANK AND RETURN.	
12.21	FROM NQUTHU	0047659 - NQUTU TO NONDWENI TAXI RANK TO NONDWENI TAXI RANK ALONG MAIN G DOWN PASSENGERS EN ROUTE.	N ROAD (P36-2 AN	ID RETURN ALONG THE FORWARD ROUTE IN REVERSE.(PICKING	
12.22	FROM NQUTHU	0047669 - NQUTHU TO EMONDLO TO EMONDLO TAXI RANK ALONG P54,TURN OFF A FURN ALONG THE FORWARD ROUTE IN REVERSE.	T MASONDO CRO	DSSING WHICH BECOMES R9 PICKING UP AND DROPPING OFF EN	
12.23	FROM NONDWE R34 AND PROCE			NDLO - VRYHEID ROAD CROSSING WHICH IS R17, TURN LEFT INTO ND TURN LEFT INTO VRYHEID TAXI RANK AND RETURN ALONG	

		twomenowt			
M		transport Department:		GAZETTE	
		Transport		LGKZNG46-2023-FEB	
	SUR SUR	Province of KwaZulu-Natal		REGION: ALL	
1)	Application Nun	nber: APP0150731	2)	Gazette Number: LGKZNG46-2023-FEB	
	Applicant: L BL0 ID NO. 70050559		4)	Applicant Address: P.O BOX 89	
		UTHUKANI TAXI ASSOCIATION (HARDING)		HARDING 4680	
	Existing Licence ID NO. NOT APF	e Holder: NOT APPLICABLE PLICABLE	6)	Existing Licence Holder Address: NOT APPLICABLE	
7) .	Type of applicat	tion: NEW OPERATING LICENCE	8)	Operating Licence Number: NOTAVAILABLE	
	Vehicle Type: M		10)	1 X 15 (SEATED) + 0 (STANDING)	
	Region: UGU-O				
12.1	2100HE32019O1	0150038 - HARDING TO MATATIELE			
	LIVINGSTONE S AT N2 TURN TO	TREET UNTIL YOU APPROACH LIVINGSTONE HAWKINS	STREET INT	ET, UPON REACHING THE INTERSECTION TURN LEFT INTO ERSECTION, TURN RIGHT INTO HAWKINS STREET LEADING TO N2, IFF – LOAD) PROCEED UNTIL YOU REACH MATATIELE TAXI RANK	
12.2	2100HE61002P1	0150056 - HARDING TO CARLETONVILLE (NW)			
	LIVINGSTONE S AT N2 JOIN R56,	TREET UNTIL YOU APPROACH LIVINGSTONE /HAWKINS	S STREET IN WARDEN VI	UPON REACHING THE INTERSECTION TURN LEFT INTO TERSECTION, TURN RIGHT INTO HAWKINS STREET LEADING TO N2 LERS, VEREENINING (DROP & PASS), JOIN M2 TO CARTONVILLE E THE SAME ROUTE.	
12.3	2100HE6100G71	0150059 - HARDING TO ORKNEY			
	FROM APPROVED TAXI RANK IN HARDING EXIT AND TURN LEFT TO FIELD STREET, UPON REACHING THE INTERSECTION TURN LEFT INTO LIVINGSTONE STREET UNTIL YOU APPROACH LIVINGSTONE / HAWKINS STREET INTERSECTION, TURN RIGHT INTO HAWKINS STREET LEADING TO N2, AT N2 JOIN R56 PASS UMZIMKULU, IXOPO, RICHMOND, PIETERMARITZBURG (DROP AND PASS), JOIN THE N3 PASS HOWICK, MOOI RIVER, HARRISMITH, TURN TOWARDS BETLEHEM, PASS BETLEHEM, LANDRY& KROONSTAD AND STRAIGHT TO THE TAXI RANK IN ORKNEY AND USE THE SAME ROUTE ON RETURN.				
12.4	2100HE6100IN10	0150055 - HARDING TO RUSTENBURG			
	FROM APPROVED TAXI RANK IN HARDING EXIT AND TURN LEFT TO FIELD STREET, UPON REACHING THE INTERSECTION TURN LEFT INTO LIVINGSTONE STREET UNTIL YOU APPROACH LIVINGSTONE / HAWKINS STREET INTERSECTION, TURN RIGHT INTO HAWKINS STREET LEADING N2 AT N2 JOIN R56, PASS UMZIMKULU, IXOPO, RICHMOND, PIETERMARITZBURG (DROP AND PASS), JOIN N3 TO JOHANNESBURG PROCEED UNTIL YOU JOIN N1 NORTH GOING PASS BOKSBURG, JOIN N1 TO PRETORIA TURN INTO R562, PROCEED UNTIL JOINING R511 PROCEED TO N4 TO RUSTENBURG TAXI RANK AND USE THE SAME ROUTE ON RETURN.				
12.5	22026D11008Z10	0052026 - HARDING TO JOHANNESBURG			
	AND JOIN ALEX/ VILLIERS, HEIDE	ANDRA ROAD INTO COMMERCIAL STREET IN PIETERM. ELBERG, BOKSBURG, SPRUIT, ALBERTON AND JOINING	ARITZBURG, 3 M2 TO RISS	TO N2, JOIN R56, PASS UMZIMKHULU, RICHMOND, THORNVILLE, JOIN N3 AND PASS HOWICK, MOOI RIVER, HARRISMITH, WARDEN, IK STREET AND TURN RIGHT INTO DE VILLIERS IN JOHANNESBURG JRG. OFFLOAD, LOAD AND RETURN ALONG THE FORWARD ROUTE	
12.6	22026D21004R1	0052004 - HARDING TAXI RANK TO DURBAN.			
	UNTIL APPROAC AND TURN TO T ROAD, TURN RIG (OFFLOAD & LO YOU JOIN SMITH	CHING LIVINGSTONE / HAWKINS STREET INTERSECTIO HE RIGHT (EAST) PROCEED AND TURN LEFT INTO JOY GHT TO OLD MAIN ROAD (TE HUIS), TURN RIGHT TO M(AD), (SWINTON ROAD), PROCEED TO N2 UNTIL YOU JO	N, TURN RIG NER ROAD, ⁻ OBENI ROAD DIN SMITH ST	G THE INTERSECTION, TURN LEFT INTO LIVINGSTONE STREET HT INTO HAWKINS STREET LEADING TO N2. PROCEED ALONG N2 TURN LEFT INTO PROSPECTON ROAD, TURN RIGHT TO WILCOX JOIN HIMALAYAS ROAD (PENDLEBURY ROAD), TO RANK 59A REET, WARWICK AVENUE, OLD DUTCH ROAD, CENTENARY UNTIL IIL YOU REACH RANK B. OFFLOAD, LOAD AND RETURN ALONG THE	
12.7	22026D22024E10	0052009 - HARDING TAXI RANK TO KOKSTAD.			
	STREET UNTIL Y PROCEED ALON	YOU APPROACH THE LIVINGSTONE / HAWKINS STREET	INTERSECT	EACHING THE INTERSECTION, TURN LEFT INTO LIVINGSTONE ION TURN RIGHT INTO HAWKINS STREET LEADING TO N2. OVED TAXI RANK IN KOKSTAD TAXI RANK OFFLOAD, LOAD AND	
12.8	22026D22026D0	0052007 - HARDING TAXI RANK TO IZINGOLWENI.			
	STREET UNTIL Y PROCEED ALON	YOU APPROACH THE LIVINGSTONE / HAWKINS STREET	INTERSECT	REACHING THE INTERSECTION YOU TURN LEFT INTO LIVINGSTONE ION; TURN RIGHT INTO HAWKINS STREET LEADING TO N2. TO THE RIGHT INTO APPROVED TAXI RANK IN IZINGOLWENI.	
12.9	22026D22026D0	0052010 - HARDING TAXI RANK TO EGUGWINI.			
	STREET UNTIL A	APPROACHING THE LIVINGSTONE / HAWKINS STREET I	INTERSECTION TURN TO TH	ACHING THE INTERSECTION, TURN LEFT INTO LIVINGSTONE DN; TURN RIGHT INTO HAWKINS STREET LEADING TO N2. E LEFT TO UMZIMKULU ROAD AND PROCEED INTO APPROVED JTE IN REVERSE.	
12.10	22026D22026D0	0052011 - HARDING TO KWA-JALI			
	STREET UNTIL A	APPROACHING THE LIVINGSTONE / HAWKINS STREET I	INTERSECTION ING TO THE L	ACHING THE INTERSECTION, TURN LEFT INTO LIVINGSTONE IN; AND TURN RIGHT INTO HAWKINS STREET LEADING TO N2. EFT (WEZA ROAD), PROCEED AGAIN INTO APPROVED TAXI RANK N REVERSE.	

		transport		
25		transport Department:		GAZETTE
The second	A A	Transport		LGKZNG46-2023-FEB
	States State	Province of KwaZulu-Nata	al	REGION: ALL
12.11	FROM APPROVE		T TO FIELD STREET UPON REACHING THE INTEI	
		TURN LEFT (WEST) PROCEEDS INTO	AWKINS STREET INTERSECTION; TURN RIGHT II) APPROVED TAXI RANK IN IKHWEZI (WEZA ROA)	NTO HAWKINS STREET LEADING TO N2. PROCEED D). OFFLOAD, LOAD AND RETURN ALONG THE
12.12	22026D22026D00	0052013 - HARDING TAXI RANK TO WE	EZA SAWMILL.	
	STREET UNTIL Y	OU APPROACH THE LIVINGSTONE / IG N2 AND TURN LEFT (WEZA ROAD)	T TO FIELD STREET UPON REACHING THE INTEI HAWKINS STREET INTERSECTION; TURN RIGHT INTO APPROVED TAXI RANK IN SAWMILL. OFFLO	
12.13	22026D22026D00	0052014 - HARDING TAXI RANK TO KV	VA MBOTHO.	
	STREET UNTIL A	APPROACHING THE LIVINGSTONE / H. TURN RIGHT (EAST), PROCEED INTO	T TO FIELD STREET UPON REACHING THE INTEI AWKINS STREET INTERSECTION, TURN RIGHT II APPROVED TAXI RANK IN KWAMBOTHO. OFFLO	NTO HAWKINS STREET LEADING TO N2. PROCEED
12.14	22026D22026D00	0052015 - HARDING TO SANTOMBE		
	STREET UNTIL A	APPROACHING LIVINGSTONE / HAWK TURN RIGHT (EAST), PROCEED INTO	T TO FIELD STREET UPON REACHING THE INTEI INS STREET INTERSECTION, TURN RIGHT INTO I APPROVED TAXI RANK IN SANTOMBE. OFFLOAD	HAWKINS STREET LEADING TO N2. PROCEED
12.15	22026D22026D00	0052016 - HARDING TAXI RANK TO NY	′USWA.	
	STREET UNTIL Y	OU APPROACH THE LIVINGSTONE / IG N2 AND TURN RIGHT (EAST), PRO	T TO FIELD STREET UPON REACHING THE INTEI HAWKINS STREET INTERSECTION; TURN RIGHT CEED INTO APPROVED TAXI RANK IN NYUSWA. (INTO HAWKINS STREET LEADING TO N2.
12.16	22026D22026D00	0052017 - HARDING TO RIETVLEI		
	STREET UNTIL A ALONG N2 AND	PPROACHING THE LIVINGSTONE/HA	YOU JOIN R56 (MANUBER) AND TURN RIGHT AN	TO HAWKINS STREET LEADING TO N2. PROCEED
12.17	22026D22026D00	0052018 - HARDING TO NGUNJINI		
	STREET UNTIL Y PROCEED ALON	OU APPROACH THE LIVINGSTONE /		
12.18	22026D22026D00	0052019 - HARDING TO KWA-GQIGQA		
	UNTIL APPROAD	CHING THE LIVINGSTONE / HAWKINS	T TO FIELD STREET UPON REACHING THE INTEI STREET INTERSECTION, TURN RIGHT INTO HAW ROAD UNTIL YOU TURN TO THE LEFT TO KWA-G N ALONG THE FORWARD ROUTE IN REVERSE.	KINS STREET LEADING TO N2. AT HAWKINS
12.19	22026D22026D00	0052020 - HARDING TO KWAMACHI		
	LEFT INTO LIVIN ROAD UNTIL YO	GSTONE STREET UNTIL YOU APPRO	FIELD STREET UPON REACHING THE LIVINGSTO ACH THE LIVINGSTONE / HAWKINS STREET YOU ROAD P58 AND PROCEED INTO APPROVED TAX	J TURN TO THE LEFT AND PROCEED WITH BIZANA
12.20	22026D22026D00	0052021 - HARDING TO UMZIMKHULU		
		ED TAXI RANK IN HARDING PROCEED AND RETURN ALONG THE FORWAR	ALONG HAWKINS STREET INTO N2, JOIN R56 TO D ROUTE IN REVERSE.	O APPROVED TAXI RANK UMZIMKHULU.
12.21	22026D22026D00	0052022 - HARDING TO BIZANA.		
		PROVED TAXI RANK IN BIZANA IN TH	ONG HAWKINS STREET INTO N2, PROCEED UN E EASTERN CAPE. OFFLOAD, LOAD AND RETUR	TIL YOU JOIN GUNDRIFT/BIZANA, AND TURN LEFT N ALONG THE FORWARD ROUTE FORWARD
12.22	THEN TURN LEF		IK IN HARDING PROCEED ALONG HAWKINS STR I LEFT INTO R61 (PHAKADE) PROCEED INTO APF D ROUTE IN REVERSE.	
	ALTERNATIVELY HARDING.	TURN AT MAGUSHENI (R61) TOWAF	RDS BIZANA, TURN LEFT AND JOIN HARDING RO	AD AT THE NOMLACU TURN OFF PROCEED TO
12.23	AND TURN LEFT FLAGSTAFF (DR	TOWARDS UMTATA AND TURN LEFT OP OFF), PROCEED ALONG R61 TO L	IK IN HARDING PROCEED ALONG HAWKINS STR INTO R61 (PHAKADE) PROCEDD AND TURN RIG USIKISIKI TAXI RANK. OFFLOAD, LOAD AND RET DS BIZANA, TURN LEFT AND JOIN HARDING ROA	HT AT MAGUSHENI AND PROCEED TO URN ALONG THE FORWARD ROUTE IN REVERSE.
12.24	22026D22067A10	0052006 - HARDING TO PORT SHEPST	ONE	
	UNTIL APPROAC	CHING THE LIVINGSTONE / HAWKINS N TO THE RIGHT (EAST) AND PROCE	FIELD STREET UPON REACHING THE INTERSEC STREET INTERSECTION, AND TURN RIGHT INTO ED TO APPROVED TAXI RANK IN PORT SHEPSTO	HAWKINS STREET LEADING TO N2. PROCEED

			transport Department: Transport Province of KwaZulu-Natal		GAZETTE LGKZNG46-2023-FEB REGION: ALL
-	12.25	FROM HARDING APPROACHING LEFT (WEST) PR PIETERMARITZB	THE LIVINGSTONE / HAWKINS STREET I OCEED UNTIL TURNING RIGHT TO R56. URG EITHER TURN LEFT INTO COLLEG	EET, UPON REACHING THE INTERSECTION, TURN INTERSECTION AND TURN RIGHT INTO HAWKINS PROCEED ALONG R56 AND PASS UMZIMKULU, I E ROAD OR TURN LEFT INTO COMMERCIAL ROA	STREET LEADING TO N2. AT N2, TURN TO THE XOPO, RICHMOND, AND AT D UNTIL JOINING LONGMARKET STREET INTO
	12.26	APPROVED TAXI RANK IN PIETERMARITZBURG. OFFLOAD, LOAD AND RETURN ALONG THE FORWARD ROUTE IN REVERSE. ONLY DROP OFF AT MZIMKHULU, IXOPO AND RICHMOND. 22026D7204W610052027 - HARDING TO WELKOM			
	0	FROM APPROVE	ED TAXI RANK IN HARDING PROCEED AL NDRA ROAD INTO COMMERCIAL STREI LEHEM, SENEKAL, WINBURG, JOIN R73	LONG HAWKINS STREET INTO N2, JOIN R56, PAS: ET IN PIETERMARITZBURG, JOIN N3 AND PASS H TO VIRGINIA INTO WELKOM TAXI RANK. OFFLO,	IOWICK, MOOI RIVER, HARRISMITH, JOIN N5

		transport		GAZETTE	
23		Department:			
		Transport			
	State	Province of KwaZulu-Natal		REGION: ALL	
1)	Application Nur	nber: APP0150733	2)	Gazette Number: LGKZNG46-2023-FEB	
	Applicant: L BLO		4)	Applicant Address: P.O BOX 89	
		IUTHUKANI TAXI ASSOCIATION (HARDING)		HARDING	
	Existing Licence ID NO. NOT APP	e Holder: NOT APPLICABLE LICABLE	6)	4680 Existing Licence Holder Address: NOT APPLICABLE	
7)	Type of applicat	ion: NEW OPERATING LICENCE	8)	Operating Licence Number: NOTAVAILABLE	
	Vehicle Type: M	INIBUS	10)	1 X 15 (SEATED) + 0 (STANDING)	
11)	Region: UGU-O	GWINI			
12.1	2100HE32019O1	0150038 - HARDING TO MATATIELE			
	LIVINGSTONE S AT N2 TURN TO	TREET UNTIL YOU APPROACH LIVINGSTONE HAWKINS S	TREET INT	ET, UPON REACHING THE INTERSECTION TURN LEFT INTO ERSECTION, TURN RIGHT INTO HAWKINS STREET LEADING TO N2, FF – LOAD) PROCEED UNTIL YOU REACH MATATIELE TAXI RANK	
12.2	2100HE61002P1	0150056 - HARDING TO CARLETONVILLE (NW)			
	LIVINGSTONE S AT N2 JOIN R56,	ED TAXI RANK IN HARDING EXIT AND TURN LEFT TO FIEL TREET UNTIL YOU APPROACH LIVINGSTONE /HAWKINS S PASS UMZIMKULU, IXOPO, MOOI RIVER, HARRISMITH, W OP & PASS) JOIN M2 TO CARLETON TAXI RANK AND ON R	TREET IN ARDEN VIL	ERSECTION, TURN RIGHT INTO HAWKINS STREET LEADING TO N2 LERS, VEREENINING (DROP & PASS), JOIN M2 TO CARTONVILLE	
12.3	2100HE6100G71	0150059 - HARDING TO ORKNEY			
	FROM APPROVED TAXI RANK IN HARDING EXIT AND TURN LEFT TO FIELD STREET, UPON REACHING THE INTERSECTION TURN LEFT INTO LIVINGSTONE STREET UNTIL YOU APPROACH LIVINGSTONE / HAWKINS STREET INTERSECTION, TURN RIGHT INTO HAWKINS STREET LEADING TO N2, AT N2 JOIN R56 PASS UMZIMKULU, IXOPO, RICHMOND, PIETERMARITZBURG (DROP AND PASS), JOIN THE N3 PASS HOWICK, MOOI RIVER, HARRISMITH, TURN TOWARDS BETLEHEM, PASS BETLEHEM, LANDRY& KROONSTAD AND STRAIGHT TO THE TAXI RANK IN ORKNEY AND USE THE SAME ROUTE ON RETURN.				
12.4	2100HE6100IN10	150055 - HARDING TO RUSTENBURG			
	FROM APPROVED TAXI RANK IN HARDING EXIT AND TURN LEFT TO FIELD STREET, UPON REACHING THE INTERSECTION TURN LEFT INTO LIVINGSTONE STREET UNTIL YOU APPROACH LIVINGSTONE / HAWKINS STREET INTERSECTION, TURN RIGHT INTO HAWKINS STREET LEADING N2 AT N2 JOIN R56, PASS UMZIMKULU, IXOPO, RICHMOND, PIETERMARITZBURG (DROP AND PASS), JOIN N3 TO JOHANNESBURG PROCEED UNTIL YOU JOIN N1 NORTH GOING PASS BOKSBURG, JOIN N1 TO PRETORIA TURN INTO R562, PROCEED UNTIL JOINING R511 PROCEED TO N4 TO RUSTENBURG TAXI RANK AND USE THE SAME ROUTE ON RETURN.				
12.5	22026D11008Z10	0052026 - HARDING TO JOHANNESBURG			
	AND JOIN ALEX/ VILLIERS, HEIDE	ANDRA ROAD INTO COMMERCIAL STREET IN PIETERMAR ELBERG, BOKSBURG, SPRUIT, ALBERTON AND JOINING M	ITZBURG, 12 TO RISS	TO N2, JOIN R56, PASS UMZIMKHULU, RICHMOND, THORNVILLE, JOIN N3 AND PASS HOWICK, MOOI RIVER, HARRISMITH, WARDEN, IK STREET AND TURN RIGHT INTO DE VILLIERS IN JOHANNESBURG JRG. OFFLOAD, LOAD AND RETURN ALONG THE FORWARD ROUTE	
12.6	22026D21004R1	0052004 - HARDING TAXI RANK TO DURBAN.			
	UNTIL APPROAC AND TURN TO T ROAD, TURN RIG (OFFLOAD & LO	CHING LIVINGSTONE / HAWKINS STREET INTERSECTION, HE RIGHT (EAST) PROCEED AND TURN LEFT INTO JOYNN GHT TO OLD MAIN ROAD (TE HUIS), TURN RIGHT TO MOB AD), (SWINTON ROAD), PROCEED TO N2 UNTIL YOU JOIN I STREET, WARWICK AVENUE, OLD DUTCH ROAD, CENTI	TURN RIG ER ROAD, 1 ENI ROAD I SMITH ST	G THE INTERSECTION, TURN LEFT INTO LIVINGSTONE STREET HT INTO HAWKINS STREET LEADING TO N2. PROCEED ALONG N2 URN LEFT INTO PROSPECTON ROAD, TURN RIGHT TO WILCOX JOIN HIMALAYAS ROAD (PENDLEBURY ROAD), TO RANK 59A REET, WARWICK AVENUE, OLD DUTCH ROAD, CENTENARY UNTIL I'L YOU REACH RANK B. OFFLOAD, LOAD AND RETURN ALONG THE	
12.7	22026D22024E10	0052009 - HARDING TAXI RANK TO KOKSTAD.			
	STREET UNTIL Y PROCEED ALON	OU APPROACH THE LIVINGSTONE / HAWKINS STREET IN	ITERSECT	EACHING THE INTERSECTION, TURN LEFT INTO LIVINGSTONE ON TURN RIGHT INTO HAWKINS STREET LEADING TO N2. DVED TAXI RANK IN KOKSTAD TAXI RANK OFFLOAD, LOAD AND	
12.8	22026D22026D0	0052007 - HARDING TAXI RANK TO IZINGOLWENI.			
	STREET UNTIL Y PROCEED ALON	YOU APPROACH THE LIVINGSTONE / HAWKINS STREET IN	NTERSECT	EACHING THE INTERSECTION YOU TURN LEFT INTO LIVINGSTONE ON: TURN RIGHT INTO HAWKINS STREET LEADING TO N2. TO THE RIGHT INTO APPROVED TAXI RANK IN IZINGOLWENI.	
12.9	22026D22026D0	0052010 - HARDING TAXI RANK TO EGUGWINI.			
	STREET UNTIL A PROCEED ALON TAXI RANK IN G	APPROACHING THE LIVINGSTONE / HAWKINS STREET IN IG N2 AND TURN TO THE RIGHT, PROCEED UNTIL YOU TI UGWINI. OFFLOAD, LOAD AND RETURN ALONG THE FOR	FERSECTIC	CHING THE INTERSECTION, TURN LEFT INTO LIVINGSTONE IN; TURN RIGHT INTO HAWKINS STREET LEADING TO N2. E LEFT TO UMZIMKULU ROAD AND PROCEED INTO APPROVED ITE IN REVERSE.	
12.10		0052011 - HARDING TO KWA-JALI			
	STREET UNTIL A	APPROACHING THE LIVINGSTONE / HAWKINS STREET IN	FERSECTIC	CHING THE INTERSECTION, TURN LEFT INTO LIVINGSTONE NI; AND TURN RIGHT INTO HAWKINS STREET LEADING TO N2. EFT (WEZA ROAD), PROCEED AGAIN INTO APPROVED TAXI RANK N REVERSE.	

		transport		GAZETTE
2		Department:		
R		Transport		LGKZNG46-2023-FEB
	STATE STATE	Province of KwaZulu-Nata	I	REGION: ALL
12.11	FROM APPROVE	APPROACHING THE LIVINGSTONE / HA TURN LEFT (WEST) PROCEEDS INTO	TO FIELD STREET UPON REACHING THE INTER WKINS STREET INTERSECTION; TURN RIGHT IN APPROVED TAXI RANK IN IKHWEZI (WEZA ROAD	TO HAWKINS STREET LEADING TO N2. PROCEED
12.12		0052013 - HARDING TAXI RANK TO WE	ZA SAWMILL.	
	STREET UNTIL Y	YOU APPROACH THE LIVINGSTONE / H IG N2 AND TURN LEFT (WEZA ROAD) I	TO FIELD STREET UPON REACHING THE INTER: IAWKINS STREET INTERSECTION; TURN RIGHT II NTO APPROVED TAXI RANK IN SAWMILL. OFFLO/	NTO HAWKINS STREET LEADING TO N2.
12.13	22026D22026D00	0052014 - HARDING TAXI RANK TO KW	A MBOTHO.	
	STREET UNTIL A ALONG N2 AND ROUTE IN REVE	APPROACHING THE LIVINGSTONE / HA TURN RIGHT (EAST), PROCEED INTO / RSE.	TO FIELD STREET UPON REACHING THE INTER: WKINS STREET INTERSECTION, TURN RIGHT IN APPROVED TAXI RANK IN KWAMBOTHO. OFFLOA	TO HAWKINS STREET LEADING TO N2. PROCEED
12.14	22026D22026D00	0052015 - HARDING TO SANTOMBE		
	STREET UNTIL A ALONG N2 AND ROUTE IN REVE	APPROACHING LIVINGSTONE / HAWKII TURN RIGHT (EAST), PROCEED INTO / RSE.	TO FIELD STREET UPON REACHING THE INTER NS STREET INTERSECTION, TURN RIGHT INTO H. APPROVED TAXI RANK IN SANTOMBE. OFFLOAD,	AWKINS STREET LEADING TO N2. PROCEED
12.15	22026D22026D00	0052016 - HARDING TAXI RANK TO NYI	JSWA.	
	STREET UNTIL Y	YOU APPROACH THE LIVINGSTONE / H IG N2 AND TURN RIGHT (EAST), PROC	TO FIELD STREET UPON REACHING THE INTER: IAWKINS STREET INTERSECTION; TURN RIGHT II EED INTO APPROVED TAXI RANK IN NYUSWA. OI	NTO HAWKINS STREET LEADING TO N2.
12.16	22026D22026D00	0052017 - HARDING TO RIETVLEI		
	STREET UNTIL A ALONG N2 AND RIETVLEI. OFFLO	APPROACHING THE LIVINGSTONE/HAV TURN LEFT (WEZA) PROCEED UNTIL V OAD, LOAD AND RETURN ALONG THE	TO FIELD STREET UPON REACHING THE INTER: VKINS STREET INTERSECTION; TURN RIGHT INTO (OU JOIN R56 (MANUBER) AND TURN RIGHT AND FORWARD ROUTE IN REVERSE.	O HAWKINS STREET LEADING TO N2. PROCEED
12.17		0052018 - HARDING TO NGUNJINI		
	STREET UNTIL Y PROCEED ALON	YOU APPROACH THE LIVINGSTONE / H	TO FIELD STREET UPON REACHING THE INTER: IAWKINS STREET INTERSECTION; TURN RIGHT II UNTIL YOU TURN TO THE RIGHT AT SINGISI ROA THE FORWARD ROUTE IN REVERSE.	NTO HAWKINS STREET LEADING TO N2.
12.18	22026D22026D00	0052019 - HARDING TO KWA-GQIGQA		
	UNTIL APPROAD	CHING THE LIVINGSTONE / HAWKINS S LEFT AND PROCEED ALONG BIZANA F	TO FIELD STREET UPON REACHING THE INTER: TREET INTERSECTION, TURN RIGHT INTO HAWK OAD UNTIL YOU TURN TO THE LEFT TO KWA-GG NALONG THE FORWARD ROUTE IN REVERSE.	KINS STREET LEADING TO N2. AT HAWKINS
12.19	22026D22026D00	0052020 - HARDING TO KWAMACHI		
	LEFT INTO LIVIN ROAD UNTIL YO	IGSTONE STREET UNTIL YOU APPROA	IELD STREET UPON REACHING THE LIVINGSTON CCH THE LIVINGSTONE / HAWKINS STREET YOU ' ROAD P58 AND PROCEED INTO APPROVED TAXI	TURN TO THE LEFT AND PROCEED WITH BIZANA
12.20	22026D22026D00	0052021 - HARDING TO UMZIMKHULU.		
		ED TAXI RANK IN HARDING PROCEED) AND RETURN ALONG THE FORWARD	ALONG HAWKINS STREET INTO N2, JOIN R56 TO) ROUTE IN REVERSE.	APPROVED TAXI RANK UMZIMKHULU.
12.21	22026D22026D00	0052022 - HARDING TO BIZANA.		
		PROVED TAXI RANK IN BIZANA IN THE	ONG HAWKINS STREET INTO N2, PROCEED UNTI E EASTERN CAPE. OFFLOAD, LOAD AND RETURN	
12.22	THEN TURN LEF		K IN HARDING PROCEED ALONG HAWKINS STRE LEFT INTO R61 (PHAKADE) PROCEED INTO APPR) ROUTE IN REVERSE.	
	ALTERNATIVELY HARDING.	: TURN AT MAGUSHENI (R61) TOWAR	DS BIZANA, TURN LEFT AND JOIN HARDING ROA	D AT THE NOMLACU TURN OFF PROCEED TO
12.23	AND TURN LEFT FLAGSTAFF (DR	TOWARDS UMTATA AND TURN LEFT OP OFF), PROCEED ALONG R61 TO LI	K IN HARDING PROCEED ALONG HAWKINS STRE INTO R61 (PHAKADE) PROCEDD AND TURN RIGH JSIKISIKI TAXI RANK. OFFLOAD, LOAD AND RETU JSI BIZANA, TURN LEFT AND JOIN HARDING ROAD	IT AT MAGUSHENI AND PROCEED TO IRN ALONG THE FORWARD ROUTE IN REVERSE.
12.24	22026D22067A10	0052006 - HARDING TO PORT SHEPST	ONE	
	UNTIL APPROAC	CHING THE LIVINGSTONE / HAWKINS S N TO THE RIGHT (EAST) AND PROCEE	FIELD STREET UPON REACHING THE INTERSECT STREET INTERSECTION, AND TURN RIGHT INTO H D TO APPROVED TAXI RANK IN PORT SHEPSTON	AWKINS STREET LEADING TO N2. PROCEED

		transport Department: Transport Province of KwaZulu-Natal	GAZETTE LGKZNG46-2023-FEB REGION: ALL
12.25	FROM HARDING APPROACHING LEFT (WEST) PF PIETERMARITZE APPROVED TAX	THE LIVINGSTONE / HAWKINS STREET INTERSECTION / ROCEED UNTIL TURNING RIGHT TO R56. PROCEED ALO	CHING THE INTERSECTION, TURN LEFT INTO LIVINGSTONE STREET UNTIL AND TURN RIGHT INTO HAWKINS STREET LEADING TO N2. AT N2, TURN TO THE NG R56 AND PASS UMZIMKULU, IXOPO, RICHMOND, AND AT RN LEFT INTO COMMERCIAL ROAD UNTIL JOINING LONGMARKET STREET INTO
12.26	FROM APPROVE	ANDRA ROAD INTO COMMERCIAL STREET IN PIETERMA HLEHEM, SENEKAL, WINBURG, JOIN R73 TO VIRGINIA IN	STREET INTO N2, JOIN R56, PASS UMZIMKHULU, RICHMOND, THORNVILLE, RITZBURG, JOIN N3 AND PASS HOWICK, MOOI RIVER, HARRISMITH, JOIN N5 TO WELKOM TAXI RANK. OFFLOAD, LOAD AND RETURN ALONG THE FORWARD

		transport Department: Transport Province of KwaZulu-Natal		GAZETTE LGKZNG46-2023-FEB REGION: ALL	
1)	Application Num	nber: APP0150734	2)	Gazette Number: LGKZNG46-2023-FEB	
3)	Applicant: PM B ID NO. 72090704 Association: NO		4)	Applicant Address: P.O BOX 6521 NQUTHU 3135	
5)	Existing Licence ID NO. NOT APP	Bit Holder: NOT APPLICABLE	6)	Existing Licence Holder Address: NOT APPLICABLE	
7)	Type of applicat	ion: NEW OPERATING LICENCE	8)	Operating Licence Number: NOTAVAILABLE	
9)	Vehicle Type: M		10)	1 X 15 (SEATED) + 0 (STANDING)	
11)	Region: UMZIN				
12.1		0047658 - NQUTHU TO DUNDEE			
		TAXI RANK, INTO P36/2 INTO R68, LEFT INTO R3 JTHU ALONG THE FORWARD ROUTE IN REVER		REET, RIGHT INTO SMITH STREET INTO DUNDEE TAXI RANK AND	
12.2	FROM NQUTHU	0047664 - NQUTU TO QHUDENI TAXI RANK INTO AND ALONG R68 AND AND TU VARD ROUTE IN REVERSE.	IRN RIGHT INTO P16/	3 TO P32 KWABALOYI QHUDENI AND RETURN TO NQUTHU WITH	
12.3	2207GY2207GY00047665 - SIBONGILE TO NQUTU FROM SIBONGILE ALONG L1993 INTO R68 AND PROCEED INTO NQUTHU TAXI RANK AND RETURN.				
12.4	2207GY2207GY00047666 - MABULULWANE TO NQUTU FROM MABULULWANE SUB TAXI RANK INTO AND ALONG D1297 INTO R68 AND PROCEED TO NQUTHU TAXI RANK AND RETURN.				
12.5	2207GY2207GY00047672 - ZICOLE TO NQUTU FROM KWAMBATHA TRADING STORE INTO AND ALONG D1347, RIGHT INTO P54 AND PROCEED TO NQUTHU TAXI RANK AND RETURN ALONG THE FORWARD ROUTE IN REVERSE.				
12.6	2207GY2207GY00047673 - ST. AUGUSTINE TO NQUTU FROM AUGUSTINE'S SCHOOL INTO AND ALONG D1361,RIGHT INTO R68 AND PROCEED TO NQUTHU TAXI RANK AND RETURN ALONG THE FORWARD ROUTE IN RESERVE.				
2.7	2207GY2207GY00047674 - SILUTSHANA TO NQUTU FROM SILUTSHANA SUB RANK INTO AND ALONG R68 TO NQUTHU TAXI RANK AND RETURN ALONG THE FORWARD ROUTE IN RESERVE				
2.8	2207GY2207GY00047675 - HLATHI DAM TO NQUTU FROM HLATHI DAM SUB RANK INTO AND ALONG R68 TO NQUTHU TAXI RANK AND RETURN ALONG THE FORWARD ROUTE IN RESERVE.				
12.9	2207GY2207GY00047676 - ISANDLWANA TO NQUTHU FROM ISANDLWANA SUB RANK INTO AND ALONG P58,TURN LEFT INTO R68 AND PROCEED TO NQUTHU TAXI RANK AND RETURN ALONG THE FORWARD ROUTE IN REVERSE.				
12.10			INTO R68 AND PROC	EED TO NQUTHU TAXI RANK AND RETURN ALONG THE FORWARE	
12.11		0050375 - MABULULWANE TO NQUTU WANE SUB TAXI RANK INTO AND ALONG D1293	7 INTO R68 AND PRO	CEED TO NQUTHU TAXI RANK AND RETURN.	
12.12		0050409 - HLAZAKAZI TO NQUTHO ZI SUB TAXI RANK INTO AND ALONG D1362, INT	TO R68 AND PROCEE	D TO NQUTHU TAXI RANK AND RETURN.	
12.13	2207GY2207GY0 FROM MBOKOD	0050410 - MBOKODWENI TO NQUTU WE TO NQUTHU INTO AND ALONG L1992, INTO	R68 PROCEED TO N	QUTHU TAXI RANK AND RETURN.	
12.14		0050411 - GRACE SUB TO NQUTU UB RANK INTO AND ALONG P53 TO NQUTHU TA	AXI RANK AND RETU	RN.	
12.15		0050412 - GRACE SUB TO NZIMANDE UB RANK, INTO AND ALONG P54, INTO R34, RIG	GHT INTO P251 AND P	PROCEED TO NZIMANDE MINE AND RETURN.	
12.16		0050413 - GRACE SUB TO NZIMANDE UB RANK, INTO AND ALONG P54, INTO R34, RIG	GHT INTO P251 AND F	PROCEED TO NZIMANDE MINE AND RETURN.	
12.17		0050414 - GRACE SUB TO MONDLO UB RANK TO MONDLO ALONG P411 AND RETUF	RN.		
12.18	FROM GRACE S	0050415 - GRACE SUB TO DUNDEE UB RANK TO DUNDEE, INTO AND ALONG P54, L HE DUNDEE TAXI RANK AND RETURN.	EFT INTO AND ALON	IG P34-2, INTO P33 INTO VICTORIA STREET, RIGHT INTO SMITH	
12.19			RIGHT INTO AND ALC	ONG P34-2, INTO KERK -CHURCH STREET, TO THE VRYHEID TAXI	
12.20		0050418 - GRACE SUB TO UTRECHT UB TAXI RANK, INTO AND ALONG P54, INTO R34	4 (P41), AND PROCEE	ED TO UTRECHT, LEFT INTO UTRECHT TAXI RANK AND RETURN.	
12.21	FROM NQUTHU	0047659 - NQUTU TO NONDWENI TAXI RANK TO NONDWENI TAXI RANK ALONG N 3 DOWN PASSENGERS EN ROUTE.	MAIN ROAD (P36-2 AN	ND RETURN ALONG THE FORWARD ROUTE IN REVERSE.(PICKING	
12.22	FROM NQUTHU	047669 - NQUTHU TO EMONDLO TO EMONDLO TAXI RANK ALONG P54,TURN OF FURN ALONG THE FORWARD ROUTE IN REVER		DSSING WHICH BECOMES R9 PICKING UP AND DROPPING OFF EN	
12.23	FROM NONDWE	ED INTO AND ALONG EAST STREET, LEFT INTO		NDLO - VRYHEID ROAD CROSSING WHICH IS R17, TURN LEFT INTO ND TURN LEFT INTO VRYHEID TAXI RANK AND RETURN ALONG	

		transport Department: Transport Province of KwaZulu-Natal		GAZETTE LGKZNG46-2023-FEB REGION: ALL		
1)	Application Nu	nber: APP0150737	2)	Gazette Number: LGKZNG46-2023-FEB		
3)	Applicant: WP I ID NO. 8003145 Association: NO		4)	Applicant Address: P O BOX 2891 NQUTHU KWAZULU-NATAL 3135		
5)	Existing Licence ID NO. NOT API	e Holder: NOT APPLICABLE PLICABLE	6)	Existing Licence Holder Address: NOT APPLICABLE		
7)	Type of applica	tion: NEW OPERATING LICENCE	8)	Operating Licence Number: NOTAVAILABLE		
9)	Vehicle Type: N	IINIBUS	10)	1 X 15 (SEATED) + 0 (STANDING)		
11)	Region: UMZIN	YATHI				
12.1	1 2207GY2207BP10047658 - NQUTHU TO DUNDEE FROM NQUTHU TAXI RANK, INTO P36/2 INTO R68, LEFT INTO R33 INTO VICTORIA STREET, RIGHT INTO SMITH STREET INTO DUNDEE TAXI RANK AND					
10.0	RETURN TO NQUTHU ALONG THE FORWARD ROUTE IN REVERSE.					
12.2	2207GY2207GY20047664 - NQUTU TO QHUDENI FROM NQUTHU TAXI RANK INTO AND ALONG R68 AND AND TURN RIGHT INTO P16/3 TO P32 KWABALOYI QHUDENI AND RETURN TO NQUTHU WITH ALONG THE FOWARD ROUTE IN REVERSE.					
12.3		00047665 - SIBONGILE TO NQUTU LE ALONG L1993 INTO R68 AND PROCEED INTO NQUT	HU TAXI RANK	AND RETURN.		
12.4	2207GY207GY207GY00047666 - MABULULWANE TO NOUTU FROM MABULULWANE SUB TAXI RANK INTO AND ALONG D1297 INTO R68 AND PROCEED TO NOUTHU TAXI RANK AND RETURN.					
12.5	2207GY2207GY00047672 - ZICOLE TO NQUTU FROM KWAMBATHA TRADING STORE INTO AND ALONG D1347, RIGHT INTO P54 AND PROCEED TO NQUTHU TAXI RANK AND RETURN ALONG THE FORWARD ROUTE IN REVERSE.					
12.6	2207GY2207GY00047673 - ST. AUGUSTINE TO NQUTU FROM AUGUSTINE'S SCHOOL INTO AND ALONG D1361,RIGHT INTO R68 AND PROCEED TO NQUTHU TAXI RANK AND RETURN ALONG THE FORWARD ROUTE IN RESERVE.					
12.7	2207GY2207GY00047674 - SILUTSHANA TO NQUTU FROM SILUTSHANA SUB RANK INTO AND ALONG R68 TO NQUTHU TAXI RANK AND RETURN ALONG THE FORWARD ROUTE IN RESERVE					
12.8		00047675 - HLATHI DAM TO NQUTU DAM SUB RANK INTO AND ALONG R68 TO NQUTHU TA	XI RANK AND R	ETURN ALONG THE FORWARD ROUTE IN RESERVE.		
12.9	FROM ISANDLW	00047676 - ISANDLWANA TO NQUTHU /ANA SUB RANK INTO AND ALONG P58,TURN LEFT INT ITE IN REVERSE.	FO R68 AND PR	OCEED TO NQUTHU TAXI RANK AND RETURN ALONG THE		
12.10			R68 AND PROC	EED TO NQUTHU TAXI RANK AND RETURN ALONG THE FORWARD		
12.11		00050375 - MABULULWANE TO NQUTU LWANE SUB TAXI RANK INTO AND ALONG D1297 INTO	R68 AND PRO	CEED TO NQUTHU TAXI RANK AND RETURN.		
12.12		00050409 - HLAZAKAZI TO NQUTHO \ZI SUB TAXI RANK INTO AND ALONG D1362, INTO R68		D TO NQUTHU TAXI RANK AND RETURN.		
12.13		00050410 - MBOKODWENI TO NQUTU WE TO NQUTHU INTO AND ALONG L1992, INTO R68 PI	ROCEED TO NO	QUTHU TAXI RANK AND RETURN.		
12.14		00050411 - GRACE SUB TO NQUTU SUB RANK INTO AND ALONG P53 TO NQUTHU TAXI RAI	NK AND RETU	RN.		
12.15		00050412 - GRACE SUB TO NZIMANDE SUB RANK, INTO AND ALONG P54, INTO R34, RIGHT IN	TO P251 AND P	ROCEED TO NZIMANDE MINE AND RETURN.		
12.16		00050413 - GRACE SUB TO NZIMANDE SUB RANK, INTO AND ALONG P54, INTO R34, RIGHT IN	TO P251 AND P	ROCEED TO NZIMANDE MINE AND RETURN.		
12.17		00050414 - GRACE SUB TO MONDLO SUB RANK TO MONDLO ALONG P411 AND RETURN.				
12.18	FROM GRACE S	00050415 - GRACE SUB TO DUNDEE SUB RANK TO DUNDEE, INTO AND ALONG P54, LEFT IN THE DUNDEE TAXI RANK AND RETURN.	NTO AND ALON	G P34-2, INTO P33 INTO VICTORIA STREET, RIGHT INTO SMITH		
12.19			INTO AND ALO	NG P34-2, INTO KERK –CHURCH STREET, TO THE VRYHEID TAXI		
12.20		00050418 - GRACE SUB TO UTRECHT SUB TAXI RANK, INTO AND ALONG P54, INTO R34 (P41)	, AND PROCEE	D TO UTRECHT, LEFT INTO UTRECHT TAXI RANK AND RETURN.		
12.21	FROM NQUTHU	0047659 - NQUTU TO NONDWENI TAXI RANK TO NONDWENI TAXI RANK ALONG MAIN R G DOWN PASSENGERS EN ROUTE.	ROAD (P36-2 AN	D RETURN ALONG THE FORWARD ROUTE IN REVERSE.(PICKING		
12.22	FROM NQUTHU	0047669 - NQUTHU TO EMONDLO TO EMONDLO TAXI RANK ALONG P54,TURN OFF AT M TURN ALONG THE FORWARD ROUTE IN REVERSE.	IASONDO CRO	SSING WHICH BECOMES R9 PICKING UP AND DROPPING OFF EN		
12.23	FROM NONDWE R34 AND PROC			IDLO - VRYHEID ROAD CROSSING WHICH IS R17, TURN LEFT INTO ND TURN LEFT INTO VRYHEID TAXI RANK AND RETURN ALONG		

		transport Department: Transport Province of KwaZulu-Natal		GAZETTE LGKZNG46-2023-FEB REGION: ALL	
4	Application Num	nber: APP0150740		Gazette Number: LGKZNG46-2023-FEB	
1) 3)	Applicant: WP M ID NO. 80031456	INGUNI	2) 4)	Applicant Address: P O BOX 2891 NQUTHU KWAZULU-NATAL 3135	
5)	Existing Licence ID NO. NOT APF	Holder: NOT APPLICABLE	6)	Existing Licence Holder Address: NOT APPLICABLE	
7)	Type of applicat	ion: NEW OPERATING LICENCE	8)	Operating Licence Number: NOTAVAILABLE	
9)	Vehicle Type: M	INIBUS	10)	1 X 15 (SEATED) + 0 (STANDING)	
11)	Region: UMZINY	/ATHI			
12.1	2207GY2207BP1	0047658 - NQUTHU TO DUNDEE			
		TAXI RANK, INTO P36/2 INTO R68, LEFT INTO R33 UTHU ALONG THE FORWARD ROUTE IN REVERS		REET, RIGHT INTO SMITH STREET INTO DUNDEE TAXI RANK AND	
12.2	FROM NQUTHU	0047664 - NQUTU TO QHUDENI TAXI RANK INTO AND ALONG R68 AND AND TUR VARD ROUTE IN REVERSE.	RN RIGHT INTO P16/	3 TO P32 KWABALOYI QHUDENI AND RETURN TO NQUTHU WITH	
12.3	2207GY2207GY00047665 - SIBONGILE TO NQUTU FROM SIBONGILE ALONG L1993 INTO R68 AND PROCEED INTO NQUTHU TAXI RANK AND RETURN.				
12.4	2207GY2207GY00047666 - MABULULWANE TO NQUTU FROM MABULULWANE SUB TAXI RANK INTO AND ALONG D1297 INTO R68 AND PROCEED TO NQUTHU TAXI RANK AND RETURN.				
12.5	2207GY2207GY200047672 - ZICOLE TO NQUTU FROM KWAMBATHA TRADING STORE INTO AND ALONG D1347, RIGHT INTO P54 AND PROCEED TO NQUTHU TAXI RANK AND RETURN ALONG THE FORWARD ROUTE IN REVERSE.				
12.6	2207GY2207GY00047673 - ST. AUGUSTINE TO NQUTU FROM AUGUSTINE'S SCHOOL INTO AND ALONG D1361,RIGHT INTO R68 AND PROCEED TO NQUTHU TAXI RANK AND RETURN ALONG THE FORWARD ROUTE IN RESERVE.				
12.7	2207GY2207GY00047674 - SILUTSHANA TO NQUTU FROM SILUTSHANA SUB RANK INTO AND ALONG R68 TO NQUTHU TAXI RANK AND RETURN ALONG THE FORWARD ROUTE IN RESERVE				
12.8		0047675 - HLATHI DAM TO NQUTU AM SUB RANK INTO AND ALONG R68 TO NQUTH	U TAXI RANK AND F	RETURN ALONG THE FORWARD ROUTE IN RESERVE.	
12.9	2207GY2207GY0 FROM ISANDLW	0047676 - ISANDLWANA TO NQUTHU		ROCEED TO NQUTHU TAXI RANK AND RETURN ALONG THE	
12.10			NTO R68 AND PROC	EED TO NQUTHU TAXI RANK AND RETURN ALONG THE FORWARD	
12.11		0050375 - MABULULWANE TO NQUTU WANE SUB TAXI RANK INTO AND ALONG D1297	INTO R68 AND PRO	CEED TO NQUTHU TAXI RANK AND RETURN.	
12.12		0050409 - HLAZAKAZI TO NQUTHO ZI SUB TAXI RANK INTO AND ALONG D1362, INTO	O R68 AND PROCEE	D TO NQUTHU TAXI RANK AND RETURN.	
12.13		0050410 - MBOKODWENI TO NQUTU WE TO NQUTHU INTO AND ALONG L1992, INTO R	68 PROCEED TO N	QUTHU TAXI RANK AND RETURN.	
12.14	2207GY2207GY0	0050411 - GRACE SUB TO NQUTU UB RANK INTO AND ALONG P53 TO NQUTHU TA>			
12.15	2207GY2207GY0	0050412 - GRACE SUB TO NZIMANDE UB RANK, INTO AND ALONG P54, INTO R34, RIGH			
12.16	2207GY2207GY0	0050413 - GRACE SUB TO NZIMANDE UB RANK, INTO AND ALONG P54, INTO R34, RIGH			
12.17		0050414 - GRACE SUB TO MONDLO UB RANK TO MONDLO ALONG P411 AND RETURI	N		
12.18	FROM GRACE S	0050415 - GRACE SUB TO DUNDEE UB RANK TO DUNDEE, INTO AND ALONG P54, LE HE DUNDEE TAXI RANK AND RETURN.	FT INTO AND ALON	G P34-2, INTO P33 INTO VICTORIA STREET, RIGHT INTO SMITH	
12.19			IGHT INTO AND ALC	NG P34-2, INTO KERK –CHURCH STREET, TO THE VRYHEID TAXI	
12.20		0050418 - GRACE SUB TO UTRECHT UB TAXI RANK, INTO AND ALONG P54, INTO R34	(P41), AND PROCEE	D TO UTRECHT, LEFT INTO UTRECHT TAXI RANK AND RETURN.	
12.21	FROM NQUTHU	0047659 - NQUTU TO NONDWENI TAXI RANK TO NONDWENI TAXI RANK ALONG M/ G DOWN PASSENGERS EN ROUTE.	AIN ROAD (P36-2 AN	ID RETURN ALONG THE FORWARD ROUTE IN REVERSE.(PICKING	
12.22	2207GY2207J510 FROM NQUTHU	0047669 - NQUTHU TO EMONDLO		DSSING WHICH BECOMES R9 PICKING UP AND DROPPING OFF EN	
12.23	FROM NONDWE	047660 - NONDWENI TO VRYHEID NI INTO ALONG P63-2,LEFT INTO R48(P59-4) AND ED INTO AND ALONG EAST STREET,LEFT INTO (NDLO - VRYHEID ROAD CROSSING WHICH IS R17, TURN LEFT INTO	

		transport Department: Transport Province of KwaZulu-Natal		GAZETTE LGKZNG46-2023-FEB REGION: ALL		
1)	Application Nur	nber: APP0150743	2)	Gazette Number: LGKZNG46-2023-FEB		
3)	Applicant: FR M ID NO. 6203025 Association: NO		4)	Applicant Address: PO BOX 436 NQUTHU KWAZULU-NATAL 3135		
5)	Existing Licenc ID NO. NOT APP	e Holder: NOT APPLICABLE PLICABLE	6)	Existing Licence Holder Address: NOT APPLICABLE		
7)	Type of applica	tion: NEW OPERATING LICENCE	8)	Operating Licence Number: NOTAVAILABLE		
9)	Vehicle Type: N		10)	1 X 15 (SEATED) + 0 (STANDING)		
11)	Region: UMZIN					
12.1		0047658 - NQUTHU TO DUNDEE TAXI RANK, INTO P36/2 INTO R68, LEFT INTO R33 INTO	VICTORIA ST	REET, RIGHT INTO SMITH STREET INTO DUNDEE TAXI RANK AND		
10.0	RETURN TO NQUTHU ALONG THE FORWARD ROUTE IN REVERSE.					
12.2	2207GY2207GY00047664 - NQUTU TO QHUDENI FROM NQUTHU TAXI RANK INTO AND ALONG R68 AND AND TURN RIGHT INTO P16/3 TO P32 KWABALOYI QHUDENI AND RETURN TO NQUTHU WITH ALONG THE FOWARD ROUTE IN REVERSE.					
12.3	2207GY2207GY00047665 - SIBONGILE TO NQUTU FROM SIBONGILE ALONG L1993 INTO R68 AND PROCEED INTO NQUTHU TAXI RANK AND RETURN.					
12.4	2207GY207GY207GY20047666 - MABULULWANE TO NQUTU FROM MABULULWANE SUB TAXI RANK INTO AND ALONG D1297 INTO R68 AND PROCEED TO NQUTHU TAXI RANK AND RETURN.					
12.5	2207GY2207GY00047672 - ZICOLE TO NQUTU FROM KWAMBATHA TRADING STORE INTO AND ALONG D1347, RIGHT INTO P54 AND PROCEED TO NQUTHU TAXI RANK AND RETURN ALONG THE FORWARD ROUTE IN REVERSE.					
12.6	2207GY2207GY00047673 - ST. AUGUSTINE TO NQUTU FROM AUGUSTINE'S SCHOOL INTO AND ALONG D1361,RIGHT INTO R68 AND PROCEED TO NQUTHU TAXI RANK AND RETURN ALONG THE FORWARD ROUTE IN RESERVE.					
12.7	2207GY2207GY00047674 - SILUTSHANA TO NQUTU FROM SILUTSHANA SUB RANK INTO AND ALONG R68 TO NQUTHU TAXI RANK AND RETURN ALONG THE FORWARD ROUTE IN RESERVE					
12.8)0047675 - HLATHI DAM TO NQUTU IAM SUB RANK INTO AND ALONG R68 TO NQUTHU TAX	I RANK AND R	ETURN ALONG THE FORWARD ROUTE IN RESERVE.		
12.9	FROM ISANDLW)0047676 - ISANDLWANA TO NQUTHU 'ANA SUB RANK INTO AND ALONG P58,TURN LEFT INT(TE IN REVERSE.) R68 AND PR	OCEED TO NQUTHU TAXI RANK AND RETURN ALONG THE		
12.10			68 AND PROC	EED TO NQUTHU TAXI RANK AND RETURN ALONG THE FORWARD		
12.11)0050375 - MABULULWANE TO NQUTU .WANE SUB TAXI RANK INTO AND ALONG D1297 INTO F	R68 AND PRO	CEED TO NQUTHU TAXI RANK AND RETURN.		
12.12)0050409 - HLAZAKAZI TO NQUTHO ,ZI SUB TAXI RANK INTO AND ALONG D1362, INTO R68 /	AND PROCEE	D TO NQUTHU TAXI RANK AND RETURN.		
12.13)0050410 - MBOKODWENI TO NQUTU WE TO NQUTHU INTO AND ALONG L1992, INTO R68 PR	OCEED TO NO	QUTHU TAXI RANK AND RETURN.		
12.14)0050411 - GRACE SUB TO NQUTU UB RANK INTO AND ALONG P53 TO NQUTHU TAXI RAN	K AND RETU	RN.		
12.15)0050412 - GRACE SUB TO NZIMANDE UB RANK, INTO AND ALONG P54, INTO R34, RIGHT INTO	0 P251 AND P	ROCEED TO NZIMANDE MINE AND RETURN.		
12.16)0050413 - GRACE SUB TO NZIMANDE UB RANK, INTO AND ALONG P54, INTO R34, RIGHT INTO	0 P251 AND P	ROCEED TO NZIMANDE MINE AND RETURN.		
12.17)0050414 - GRACE SUB TO MONDLO UB RANK TO MONDLO ALONG P411 AND RETURN.				
12.18	FROM GRACE S)0050415 - GRACE SUB TO DUNDEE UB RANK TO DUNDEE, INTO AND ALONG P54, LEFT INT HE DUNDEE TAXI RANK AND RETURN.	FO AND ALON	G P34-2, INTO P33 INTO VICTORIA STREET, RIGHT INTO SMITH		
12.19			NTO AND ALO	NG P34-2, INTO KERK –CHURCH STREET, TO THE VRYHEID TAXI		
12.20		00050418 - GRACE SUB TO UTRECHT UB TAXI RANK, INTO AND ALONG P54, INTO R34 (P41),	AND PROCEE	D TO UTRECHT, LEFT INTO UTRECHT TAXI RANK AND RETURN.		
12.21	FROM NQUTHU	0047659 - NQUTU TO NONDWENI TAXI RANK TO NONDWENI TAXI RANK ALONG MAIN RC G DOWN PASSENGERS EN ROUTE.	DAD (P36-2 AN	ID RETURN ALONG THE FORWARD ROUTE IN REVERSE.(PICKING		
12.22	FROM NQUTHU	0047669 - NQUTHU TO EMONDLO TO EMONDLO TAXI RANK ALONG P54,TURN OFF AT M/ TURN ALONG THE FORWARD ROUTE IN REVERSE.	ASONDO CRO	SSING WHICH BECOMES R9 PICKING UP AND DROPPING OFF EN		
12.23	FROM NONDWE R34 AND PROC			IDLO - VRYHEID ROAD CROSSING WHICH IS R17, TURN LEFT INTO ND TURN LEFT INTO VRYHEID TAXI RANK AND RETURN ALONG		

		transport Department: Transport Province of KwaZulu-Natal		GAZETTE LGKZNG46-2023-FEB REGION: ALL	
1)	Application Nun	ber: APP0150744	2)	Gazette Number: LGKZNG46-2023-FEB	
3)	Applicant: PM N ID NO. 52080153 Association: NG		4)	Applicant Address: P.O BOX 436 NQUTHU 3135	
5)	Existing Licence ID NO. NOT APP	Holder: NOT APPLICABLE LICABLE	6)	Existing Licence Holder Address: NOT APPLICABLE	
7)	Type of applicat	ion: NEW OPERATING LICENCE	8)	Operating Licence Number: NOTAVAILABLE	
9)	Vehicle Type: M		10)	1 X 15 (SEATED) + 0 (STANDING)	
11)	Region: UMZINY				
12.1				REET. RIGHT INTO SMITH STREET INTO DUNDEE TAXI RANK AND	
	RETURN TO NO	JTHU ALONG THE FORWARD ROUTE IN REVER		REET, RIGHT INTO SMITH STREET INTO DONDEL TAXI RANK AND	
12.2	FROM NQUTHU	0047664 - NQUTU TO QHUDENI TAXI RANK INTO AND ALONG R68 AND AND TU VARD ROUTE IN REVERSE.	IRN RIGHT INTO P16/	3 TO P32 KWABALOYI QHUDENI AND RETURN TO NQUTHU WITH	
12.3	2207GY2207GY20047665 - SIBONGILE TO NQUTU FROM SIBONGILE ALONG L1993 INTO R68 AND PROCEED INTO NQUTHU TAXI RANK AND RETURN.				
12.4	2207GY2207GY00047666 - MABULULWANE TO NQUTU FROM MABULULWANE SUB TAXI RANK INTO AND ALONG D1297 INTO R68 AND PROCEED TO NQUTHU TAXI RANK AND RETURN.				
12.5	2207GY2207GY00047672 - ZICOLE TO NQUTU FROM KWAMBATHA TRADING STORE INTO AND ALONG D1347, RIGHT INTO P54 AND PROCEED TO NQUTHU TAXI RANK AND RETURN ALONG THE FORWARD ROUTE IN REVERSE.				
12.6	2207GY2207GY20047673 - ST. AUGUSTINE TO NQUTU FROM AUGUSTINE'S SCHOOL INTO AND ALONG D1361,RIGHT INTO R68 AND PROCEED TO NQUTHU TAXI RANK AND RETURN ALONG THE FORWARD ROUTE IN RESERVE.				
12.7	2207GY207GY207GY00047674 - SILUTSHANA TO NQUTU FROM SILUTSHANA SUB RANK INTO AND ALONG R68 TO NQUTHU TAXI RANK AND RETURN ALONG THE FORWARD ROUTE IN RESERVE				
12.8		0047675 - HLATHI DAM TO NQUTU AM SUB RANK INTO AND ALONG R68 TO NQUT	HU TAXI RANK AND F	RETURN ALONG THE FORWARD ROUTE IN RESERVE.	
12.9			FT INTO R68 AND PF	ROCEED TO NQUTHU TAXI RANK AND RETURN ALONG THE	
12.10			INTO R68 AND PROC	EED TO NQUTHU TAXI RANK AND RETURN ALONG THE FORWARD	
12.11		0050375 - MABULULWANE TO NQUTU WANE SUB TAXI RANK INTO AND ALONG D129	7 INTO R68 AND PRO	CEED TO NQUTHU TAXI RANK AND RETURN.	
12.12		0050409 - HLAZAKAZI TO NQUTHO ZI SUB TAXI RANK INTO AND ALONG D1362. INT	O R68 AND PROCEE	D TO NOLITHU TAXI RANK AND RETURN	
12.13	2207GY2207GY0	0050410 - MBOKODWENI TO NQUTU WE TO NQUTHU INTO AND ALONG L1992, INTO			
12.14		0050411 - GRACE SUB TO NQUTU JB RANK INTO AND ALONG P53 TO NQUTHU TA	AXI RANK AND RETU	RN.	
12.15		0050412 - GRACE SUB TO NZIMANDE JB RANK, INTO AND ALONG P54, INTO R34, RIG	GHT INTO P251 AND F	PROCEED TO NZIMANDE MINE AND RETURN.	
12.16	2207GY2207GY0	0050413 - GRACE SUB TO NZIMANDE JB RANK, INTO AND ALONG P54, INTO R34, RIG			
12.17	2207GY2207GY0	0050414 - GRACE SUB TO MONDLO JB RANK TO MONDLO ALONG P411 AND RETUI		ROOLED TO NZIMANDE MINE AND RETORN.	
12.18	FROM GRACE S	0050415 - GRACE SUB TO DUNDEE JB RANK TO DUNDEE, INTO AND ALONG P54, L HE DUNDEE TAXI RANK AND RETURN.	EFT INTO AND ALON	G P34-2, INTO P33 INTO VICTORIA STREET, RIGHT INTO SMITH	
12.19			RIGHT INTO AND ALC	NG P34-2, INTO KERK -CHURCH STREET, TO THE VRYHEID TAXI	
12.20		0050418 - GRACE SUB TO UTRECHT JB TAXI RANK, INTO AND ALONG P54, INTO R34	4 (P41), AND PROCEE	D TO UTRECHT, LEFT INTO UTRECHT TAXI RANK AND RETURN.	
12.21	FROM NQUTHU	047659 - NQUTU TO NONDWENI TAXI RANK TO NONDWENI TAXI RANK ALONG M 3 DOWN PASSENGERS EN ROUTE.	MAIN ROAD (P36-2 AN	ID RETURN ALONG THE FORWARD ROUTE IN REVERSE.(PICKING	
12.22	FROM NQUTHU	047669 - NQUTHU TO EMONDLO TO EMONDLO TAXI RANK ALONG P54,TURN OF 'URN ALONG THE FORWARD ROUTE IN REVER		SSING WHICH BECOMES R9 PICKING UP AND DROPPING OFF EN	
12.23	FROM NONDWE	ED INTO AND ALONG EAST STREET, LEFT INTO		NDLO - VRYHEID ROAD CROSSING WHICH IS R17, TURN LEFT INTO ND TURN LEFT INTO VRYHEID TAXI RANK AND RETURN ALONG	

		transport Department: Transport Province of KwaZulu-Natal		GAZETTE LGKZNG46-2023-FEB REGION: ALL	
1)	Application Nu	mber: APP0150745	2)	Gazette Number: LGKZNG46-2023-FEB	
- /	Applicant: JV T ID NO. 7401035 Association: NO		4)	Applicant Address: PO. BOX 436 NQUTHU	
5)	Existing Licenc ID NO. NOT API	e Holder: NOT APPLICABLE PLICABLE	6)	3135 Existing Licence Holder Address: NOT APPLICABLE	
7)	Type of applica	tion: NEW OPERATING LICENCE	8)	Operating Licence Number: NOTAVAILABLE	
	Vehicle Type: N		10)	1 X 15 (SEATED) + 0 (STANDING)	
11)	Region: UMZIN				
12.1	FROM NQUTHU		TORIA ST	REET, RIGHT INTO SMITH STREET INTO DUNDEE TAXI RANK AND	
12.2	2207GY2207GY FROM NQUTHU	IUTHU ALONG THE FORWARD ROUTE IN REVERSE. 20047664 - NQUTU TO QHUDENI TAXI RANK INTO AND ALONG R68 AND AND TURN RIGHT I WARD ROUTE IN REVERSE.	NTO P16/	3 TO P32 KWABALOYI QHUDENI AND RETURN TO NQUTHU WITH	
12.3		00047665 - SIBONGILE TO NQUTU LE ALONG L1993 INTO R68 AND PROCEED INTO NQUTHU T	AXI RANK	AND RETURN.	
12.4		00047666 - MABULULWANE TO NQUTU LWANE SUB TAXI RANK INTO AND ALONG D1297 INTO R68	AND PRO	CEED TO NQUTHU TAXI RANK AND RETURN.	
12.5	2207GY2207GY00047672 - ZICOLE TO NQUTU FROM KWAMBATHA TRADING STORE INTO AND ALONG D1347, RIGHT INTO P54 AND PROCEED TO NQUTHU TAXI RANK AND RETURN ALONG THE FORWARD ROUTE IN REVERSE.				
12.6	2207GY2207GY00047673 - ST. AUGUSTINE TO NQUTU FROM AUGUSTINE'S SCHOOL INTO AND ALONG D1361,RIGHT INTO R68 AND PROCEED TO NQUTHU TAXI RANK AND RETURN ALONG THE FORWARD ROUTE IN RESERVE.				
12.7	2207GY2207GY00047674 - SILUTSHANA TO NQUTU FROM SILUTSHANA SUB RANK INTO AND ALONG R68 TO NQUTHU TAXI RANK AND RETURN ALONG THE FORWARD ROUTE IN RESERVE				
12.8		00047675 - HLATHI DAM TO NQUTU DAM SUB RANK INTO AND ALONG R68 TO NQUTHU TAXI RA	NK AND F	RETURN ALONG THE FORWARD ROUTE IN RESERVE.	
12.9	FROM ISANDLW	00047676 - ISANDLWANA TO NQUTHU /ANA SUB RANK INTO AND ALONG P58,TURN LEFT INTO R6 ITE IN REVERSE.	8 AND PR	ROCEED TO NQUTHU TAXI RANK AND RETURN ALONG THE	
12.10			ND PROC	EED TO NQUTHU TAXI RANK AND RETURN ALONG THE FORWARD	
12.11		00050375 - MABULULWANE TO NQUTU LWANE SUB TAXI RANK INTO AND ALONG D1297 INTO R68	AND PRO	CEED TO NQUTHU TAXI RANK AND RETURN.	
12.12		00050409 - HLAZAKAZI TO NQUTHO AZI SUB TAXI RANK INTO AND ALONG D1362, INTO R68 AND	PROCEE	D TO NQUTHU TAXI RANK AND RETURN.	
12.13		00050410 - MBOKODWENI TO NQUTU IWE TO NQUTHU INTO AND ALONG L1992, INTO R68 PROCE	ED TO NO	QUTHU TAXI RANK AND RETURN.	
12.14		00050411 - GRACE SUB TO NQUTU SUB RANK INTO AND ALONG P53 TO NQUTHU TAXI RANK AI	ND RETU	RN.	
12.15		00050412 - GRACE SUB TO NZIMANDE SUB RANK, INTO AND ALONG P54, INTO R34, RIGHT INTO P2	251 AND P	PROCEED TO NZIMANDE MINE AND RETURN.	
12.16		00050413 - GRACE SUB TO NZIMANDE SUB RANK, INTO AND ALONG P54, INTO R34, RIGHT INTO P2	251 AND P	PROCEED TO NZIMANDE MINE AND RETURN.	
12.17		00050414 - GRACE SUB TO MONDLO SUB RANK TO MONDLO ALONG P411 AND RETURN.			
12.18	FROM GRACE S	00050415 - GRACE SUB TO DUNDEE SUB RANK TO DUNDEE, INTO AND ALONG P54, LEFT INTO A FHE DUNDEE TAXI RANK AND RETURN.	ND ALON	G P34-2, INTO P33 INTO VICTORIA STREET, RIGHT INTO SMITH	
12.19			AND ALC	NG P34-2, INTO KERK -CHURCH STREET, TO THE VRYHEID TAXI	
12.20		00050418 - GRACE SUB TO UTRECHT SUB TAXI RANK, INTO AND ALONG P54, INTO R34 (P41), AND	PROCEE	ED TO UTRECHT, LEFT INTO UTRECHT TAXI RANK AND RETURN.	
12.21	FROM NQUTHU	0047659 - NQUTU TO NONDWENI TAXI RANK TO NONDWENI TAXI RANK ALONG MAIN ROAD IG DOWN PASSENGERS EN ROUTE.	(P36-2 AN	ID RETURN ALONG THE FORWARD ROUTE IN REVERSE.(PICKING	
12.22	FROM NQUTHU	0047669 - NQUTHU TO EMONDLO TO EMONDLO TAXI RANK ALONG P54,TURN OFF AT MASO TURN ALONG THE FORWARD ROUTE IN REVERSE.	NDO CRC	SSING WHICH BECOMES R9 PICKING UP AND DROPPING OFF EN	
12.23	FROM NONDWE R34 AND PROC			NDLO - VRYHEID ROAD CROSSING WHICH IS R17, TURN LEFT INTO ND TURN LEFT INTO VRYHEID TAXI RANK AND RETURN ALONG	

		transport Department: Transport Province of KwaZulu-Natal		GAZETTE LGKZNG46-2023-FEB REGION: ALL
1)	Application Nur	nber: APP0150749	2)	Gazette Number: LGKZNG46-2023-FEB
3)	Applicant: BB M ID NO. 65080855	ASANGO	4)	Applicant Address: P O BOX 436 NQUTHU
5)	Existing Licence ID NO. NOT APP	e Holder: NOT APPLICABLE LICABLE	6)	3135 Existing Licence Holder Address: NOT APPLICABLE
7)	Type of applicat	ion: NEW OPERATING LICENCE	8)	Operating Licence Number: NOTAVAILABLE
9)	Vehicle Type: M	INIBUS	10)	1 X 15 (SEATED) + 0 (STANDING)
11)	Region: UMZIN	/ATHI		
12.1		0047658 - NQUTHU TO DUNDEE TAXI RANK, INTO P36/2 INTO R68, LEFT INTO F	R33 INTO VICTORIA ST	REET, RIGHT INTO SMITH STREET INTO DUNDEE TAXI RANK AND
12.2	2207GY2207GY0 FROM NQUTHU	UTHU ALONG THE FORWARD ROUTE IN REVE 0047664 - NQUTU TO QHUDENI TAXI RANK INTO AND ALONG R68 AND AND T WARD ROUTE IN DEVERSE		3 TO P32 KWABALOYI QHUDENI AND RETURN TO NQUTHU WITH
12.3	ALONG THE FOWARD ROUTE IN REVERSE. 2207GY2207GY00047665 - SIBONGILE TO NQUTU FROM SIBONGILE ALONG L1993 INTO R68 AND PROCEED INTO NQUTHU TAXI RANK AND RETURN.			
2.4	2207GY2207GY00047666 - MABULULWANE TO NQUTU			
12.5	FROM MABULULWANE SUB TAXI RANK INTO AND ALONG D1297 INTO R68 AND PROCEED TO NQUTHU TAXI RANK AND RETURN. 2207GY2207GY00047672 - ZICOLE TO NQUTU FROM KWAMBATHA TRADING STORE INTO AND ALONG D1347, RIGHT INTO P54 AND PROCEED TO NQUTHU TAXI RANK AND RETURN ALONG THE FORWARD ROUTE IN REVERSE.			
2.6	2207GY2207GY207GY00047673 - ST. AUGUSTINE TO NQUTU FROM AUGUSTINE'S SCHOOL INTO AND ALONG D1361,RIGHT INTO R68 AND PROCEED TO NQUTHU TAXI RANK AND RETURN ALONG THE FORWARD ROUTE IN RESERVE.			
2.7	FROM SILUTSH		THU TAXI RANK AND F	RETURN ALONG THE FORWARD ROUTE IN RESERVE
2.8		0047675 - HLATHI DAM TO NQUTU AM SUB RANK INTO AND ALONG R68 TO NQU'	THU TAXI RANK AND F	RETURN ALONG THE FORWARD ROUTE IN RESERVE.
12.9	FROM ISANDLW	0047676 - ISANDLWANA TO NQUTHU ANA SUB RANK INTO AND ALONG P58,TURN L TE IN REVERSE.	EFT INTO R68 AND PR	ROCEED TO NQUTHU TAXI RANK AND RETURN ALONG THE
12.10			N INTO R68 AND PROC	EED TO NQUTHU TAXI RANK AND RETURN ALONG THE FORWARD
12.11		0050375 - MABULULWANE TO NQUTU WANE SUB TAXI RANK INTO AND ALONG D129	97 INTO R68 AND PRO	CEED TO NQUTHU TAXI RANK AND RETURN.
2.12		0050409 - HLAZAKAZI TO NQUTHO ZI SUB TAXI RANK INTO AND ALONG D1362, IN	ITO R68 AND PROCEE	D TO NQUTHU TAXI RANK AND RETURN.
12.13		0050410 - MBOKODWENI TO NQUTU WE TO NQUTHU INTO AND ALONG L1992, INTO	D R68 PROCEED TO NO	QUTHU TAXI RANK AND RETURN.
12.14		0050411 - GRACE SUB TO NQUTU UB RANK INTO AND ALONG P53 TO NQUTHU T	AXI RANK AND RETU	RN.
2.15		0050412 - GRACE SUB TO NZIMANDE UB RANK, INTO AND ALONG P54, INTO R34, RI	GHT INTO P251 AND P	PROCEED TO NZIMANDE MINE AND RETURN.
12.16	2207GY2207GY0	0050413 - GRACE SUB TO NZIMANDE UB RANK, INTO AND ALONG P54, INTO R34, RI		
12.17		0050414 - GRACE SUB TO MONDLO UB RANK TO MONDLO ALONG P411 AND RETL	JRN.	
2.18	FROM GRACE S	0050415 - GRACE SUB TO DUNDEE UB RANK TO DUNDEE, INTO AND ALONG P54, HE DUNDEE TAXI RANK AND RETURN.	LEFT INTO AND ALON	G P34-2, INTO P33 INTO VICTORIA STREET, RIGHT INTO SMITH
2.19			RIGHT INTO AND ALC	NG P34-2, INTO KERK -CHURCH STREET, TO THE VRYHEID TAXI
2.20		0050418 - GRACE SUB TO UTRECHT UB TAXI RANK, INTO AND ALONG P54, INTO R:	34 (P41), AND PROCEE	D TO UTRECHT, LEFT INTO UTRECHT TAXI RANK AND RETURN.
12.21	FROM NQUTHU	047659 - NQUTU TO NONDWENI TAXI RANK TO NONDWENI TAXI RANK ALONG G DOWN PASSENGERS EN ROUTE.	MAIN ROAD (P36-2 AN	ID RETURN ALONG THE FORWARD ROUTE IN REVERSE.(PICKING
12.22	FROM NQUTHU	047669 - NQUTHU TO EMONDLO TO EMONDLO TAXI RANK ALONG P54,TURN O FURN ALONG THE FORWARD ROUTE IN REVE		SSING WHICH BECOMES R9 PICKING UP AND DROPPING OFF EN
12.23		047660 - NONDWENI TO VRYHEID NI INTO ALONG P63-2,LEFT INTO R48(P59-4) A		NDLO - VRYHEID ROAD CROSSING WHICH IS R17, TURN LEFT INT(

2		transport Department: Transport Province of KwaZulu-Natal		GAZETTE LGKZNG46-2023-FEB REGION: ALL	
1)	Application Num	ber: APP0150753	2)	Gazette Number: LGKZNG46-2023-FEB	
3)	Applicant: BB M/ ID NO. 65080855 Association: NQ		4)	Applicant Address: P O BOX 436 NQUTHU	
5)	Existing Licence	Holder: NOT APPLICABLE LICABLE	6)	3135 Existing Licence Holder Address: NOT APPLICABLE	
7)	Type of applicati	on: NEW OPERATING LICENCE	8)	Operating Licence Number: NOTAVAILABLE	
9)	Vehicle Type: MI		10)	1 X 15 (SEATED) + 0 (STANDING)	
11)	Region: UMZINY				
12.1	FROM NQUTHU 1	1047658 - NQUTHU TO DUNDEE "AXI RANK, INTO P36/2 INTO R68, LEFT INTO R33 INT(ITHU ALONG THE FORWARD ROUTE IN REVERSE.	O VICTORIA ST	REET, RIGHT INTO SMITH STREET INTO DUNDEE TAXI RANK AND	
12.2	FROM NQUTHU 1	0047664 - NQUTU TO QHUDENI AXI RANK INTO AND ALONG R68 AND AND TURN RIG (ARD ROUTE IN REVERSE.	GHT INTO P16/	3 TO P32 KWABALOYI QHUDENI AND RETURN TO NQUTHU WITH	
12.3	2207GY2207GY00 FROM SIBONGILI	0047665 - SIBONGILE TO NQUTU E ALONG L1993 INTO R68 AND PROCEED INTO NQUT	HU TAXI RANK	AND RETURN.	
12.4	2207GY2207GY00	0047666 - MABULULWANE TO NQUTU WANE SUB TAXI RANK INTO AND ALONG D1297 INTO			
12.5	2207GY2207GY00047672 - ZICOLE TO NQUTU FROM KWAMBATHA TRADING STORE INTO AND ALONG D1347, RIGHT INTO P54 AND PROCEED TO NQUTHU TAXI RANK AND RETURN ALONG THE FORWARD ROUTE IN REVERSE.				
12.6	2207GY2207GY00047673 - ST. AUGUSTINE TO NQUTU FROM AUGUSTINE'S SCHOOL INTO AND ALONG D1361,RIGHT INTO R68 AND PROCEED TO NQUTHU TAXI RANK AND RETURN ALONG THE FORWARD ROUTE IN RESERVE.				
12.7	2207GY2207GY00047674 - SILUTSHANA TO NQUTU FROM SILUTSHANA SUB RANK INTO AND ALONG R68 TO NQUTHU TAXI RANK AND RETURN ALONG THE FORWARD ROUTE IN RESERVE				
12.8		0047675 - HLATHI DAM TO NQUTU AM SUB RANK INTO AND ALONG R68 TO NQUTHU TA)	XI RANK AND F	RETURN ALONG THE FORWARD ROUTE IN RESERVE.	
12.9			O R68 AND PF	ROCEED TO NQUTHU TAXI RANK AND RETURN ALONG THE	
12.10			R68 AND PROC	EED TO NQUTHU TAXI RANK AND RETURN ALONG THE FORWARD	
12.11)050375 - MABULULWANE TO NQUTU WANE SUB TAXI RANK INTO AND ALONG D1297 INTO	R68 AND PRO	CEED TO NQUTHU TAXI RANK AND RETURN.	
12.12)050409 - HLAZAKAZI TO NQUTHO 21 SUB TAXI RANK INTO AND ALONG D1362, INTO R68	AND PROCEE	D TO NQUTHU TAXI RANK AND RETURN.	
12.13)050410 - MBOKODWENI TO NQUTU VE TO NQUTHU INTO AND ALONG L1992, INTO R68 PF	ROCEED TO N	QUTHU TAXI RANK AND RETURN.	
12.14		0050411 - GRACE SUB TO NQUTU JB RANK INTO AND ALONG P53 TO NQUTHU TAXI RAI	NK AND RETU	RN.	
12.15	2207GY2207GY00	0050412 - GRACE SUB TO NZIMANDE JB RANK, INTO AND ALONG P54, INTO R34, RIGHT INT			
12.16	2207GY2207GY00)050413 - GRACE SUB TO NZIMANDE JB RANK, INTO AND ALONG P54, INTO R34, RIGHT INT			
12.17		0050414 - GRACE SUB TO MONDLO JB RANK TO MONDLO ALONG P411 AND RETURN.			
12.18	FROM GRACE SU	0050415 - GRACE SUB TO DUNDEE JB RANK TO DUNDEE, INTO AND ALONG P54, LEFT IN JE DUNDEE TAXI RANK AND RETURN.	ITO AND ALON	IG P34-2, INTO P33 INTO VICTORIA STREET, RIGHT INTO SMITH	
12.19			INTO AND ALC	DNG P34-2, INTO KERK -CHURCH STREET, TO THE VRYHEID TAXI	
12.20		0050418 - GRACE SUB TO UTRECHT JB TAXI RANK, INTO AND ALONG P54, INTO R34 (P41)	, AND PROCEE	ED TO UTRECHT, LEFT INTO UTRECHT TAXI RANK AND RETURN.	
12.21	FROM NQUTHU 1	047659 - NQUTU TO NONDWENI AXI RANK TO NONDWENI TAXI RANK ALONG MAIN R 5 DOWN PASSENGERS EN ROUTE.	OAD (P36-2 AN	ND RETURN ALONG THE FORWARD ROUTE IN REVERSE.(PICKING	
12.22	FROM NQUTHU 1	047669 - NQUTHU TO EMONDLO 'O EMONDLO TAXI RANK ALONG P54,TURN OFF AT N URN ALONG THE FORWARD ROUTE IN REVERSE.	IASONDO CRC	DSSING WHICH BECOMES R9 PICKING UP AND DROPPING OFF EN	
12.23	FROM NONDWEN R34 AND PROCE			NDLO - VRYHEID ROAD CROSSING WHICH IS R17, TURN LEFT INTO ND TURN LEFT INTO VRYHEID TAXI RANK AND RETURN ALONG	

		transport Department: Transport Province of KwaZulu-Natal		GAZETTE LGKZNG46-2023-FEB REGION: ALL	
1)	Application Nun	ber: APP0150755	2)	Gazette Number: LGKZNG46-2023-FEB	
3)	Applicant: SM X ID NO. 89071061 Association: NG		4)	Applicant Address: P.O BOX 436 NQUTHU 3135	
5)	Existing Licence ID NO. NOT APP	Beneficial Holder: NOT APPLICABLE	6)	Existing Licence Holder Address: NOT APPLICABLE	
7)	Type of applicat	ion: NEW OPERATING LICENCE	8)	Operating Licence Number: NOTAVAILABLE	
9)	Vehicle Type: M		10)	1 X 15 (SEATED) + 0 (STANDING)	
11)	Region: UMZIN				
12.1					
	RETURN TO NO	JTHU ALONG THE FORWARD ROUTE IN REVER		REET, RIGHT INTO SMITH STREET INTO DUNDEE TAXI RANK AND	
12.2	FROM NQUTHU	0047664 - NQUTU TO QHUDENI TAXI RANK INTO AND ALONG R68 AND AND TU VARD ROUTE IN REVERSE.	IRN RIGHT INTO P16/	3 TO P32 KWABALOYI QHUDENI AND RETURN TO NQUTHU WITH	
12.3	2207GY2207GY00047665 - SIBONGILE TO NQUTU FROM SIBONGILE ALONG L1993 INTO R68 AND PROCEED INTO NQUTHU TAXI RANK AND RETURN.				
12.4	2207GY2207GY00047666 - MABULULWANE TO NQUTU FROM MABULULWANE SUB TAXI RANK INTO AND ALONG D1297 INTO R68 AND PROCEED TO NQUTHU TAXI RANK AND RETURN.				
12.5	2207GY2207GY00047672 - ZICOLE TO NQUTU FROM KWAMBATHA TRADING STORE INTO AND ALONG D1347, RIGHT INTO P54 AND PROCEED TO NQUTHU TAXI RANK AND RETURN ALONG THE FORWARD ROUTE IN REVERSE.				
12.6	2207GY2207GY00047673 - ST. AUGUSTINE TO NQUTU FROM AUGUSTINE'S SCHOOL INTO AND ALONG D1361,RIGHT INTO R68 AND PROCEED TO NQUTHU TAXI RANK AND RETURN ALONG THE FORWARD ROUTE IN RESERVE.				
12.7					
12.8		0047675 - HLATHI DAM TO NQUTU AM SUB RANK INTO AND ALONG R68 TO NQUTI	HU TAXI RANK AND F	RETURN ALONG THE FORWARD ROUTE IN RESERVE.	
12.9	2207GY2207GY0	0047676 - ISANDLWANA TO NQUTHU ANA SUB RANK INTO AND ALONG P58,TURN LE		ROCEED TO NQUTHU TAXI RANK AND RETURN ALONG THE	
12.10			INTO R68 AND PROC	EED TO NQUTHU TAXI RANK AND RETURN ALONG THE FORWARD	
12.11		0050375 - MABULULWANE TO NQUTU WANE SUB TAXI RANK INTO AND ALONG D1293	7 INTO R68 AND PRO	CEED TO NQUTHU TAXI RANK AND RETURN.	
12.12		0050409 - HLAZAKAZI TO NQUTHO ZI SUB TAXI RANK INTO AND ALONG D1362. INT		D TO NOLITHU TAXI RANK AND RETURN	
12.13	2207GY2207GY0	0050410 - MBOKODWENI TO NQUTU WE TO NQUTHU INTO AND ALONG L1992, INTO			
12.14	2207GY2207GY0	0050411 - GRACE SUB TO NQUTU UB RANK INTO AND ALONG P53 TO NQUTHU TA			
12.15	2207GY2207GY0	0050412 - GRACE SUB TO NZIMANDE UB RANK, INTO AND ALONG P54, INTO R34, RIG			
12.16	2207GY2207GY0	0050413 - GRACE SUB TO NZIMANDE			
12.17	2207GY2207GY0	UB RANK, INTO AND ALONG P54, INTO R34, RIG 0050414 - GRACE SUB TO MONDLO UB RANK TO MONDLO ALONG P411 AND RETUF			
12.18	FROM GRACE S	0050415 - GRACE SUB TO DUNDEE UB RANK TO DUNDEE, INTO AND ALONG P54, L HE DUNDEE TAXI RANK AND RETURN.	EFT INTO AND ALON	G P34-2, INTO P33 INTO VICTORIA STREET, RIGHT INTO SMITH	
12.19			RIGHT INTO AND ALC	NG P34-2, INTO KERK -CHURCH STREET, TO THE VRYHEID TAXI	
12.20		0050418 - GRACE SUB TO UTRECHT UB TAXI RANK, INTO AND ALONG P54, INTO R34	4 (P41), AND PROCEE	ED TO UTRECHT, LEFT INTO UTRECHT TAXI RANK AND RETURN.	
12.21	FROM NQUTHU	0047659 - NQUTU TO NONDWENI TAXI RANK TO NONDWENI TAXI RANK ALONG N 3 DOWN PASSENGERS EN ROUTE.	MAIN ROAD (P36-2 AN	ID RETURN ALONG THE FORWARD ROUTE IN REVERSE. (PICKING	
12.22	FROM NQUTHU	047669 - NQUTHU TO EMONDLO TO EMONDLO TAXI RANK ALONG P54,TURN OF FURN ALONG THE FORWARD ROUTE IN REVER		SSING WHICH BECOMES R9 PICKING UP AND DROPPING OFF EN	
12.23	FROM NONDWE	ED INTO AND ALONG EAST STREET, LEFT INTO		NDLO - VRYHEID ROAD CROSSING WHICH IS R17, TURN LEFT INTO ND TURN LEFT INTO VRYHEID TAXI RANK AND RETURN ALONG	

		transport Department: Transport Province of KwaZulu-Natal		GAZETTE LGKZNG46-2023-FEB REGION: ALL	
1)	Application Nun	nber: APP0150757	2)	Gazette Number: LGKZNG46-2023-FEB	
3)	Applicant: SM X ID NO. 89071061 Association: NG		4)	Applicant Address: P.O BOX 436 NQUTHU 3135	
5)	Existing Licence ID NO. NOT APP	Holder: NOT APPLICABLE	6)	Existing Licence Holder Address: NOT APPLICABLE	
7)		ion: NEW OPERATING LICENCE	8)	Operating Licence Number: NOTAVAILABLE	
9) 11)	Vehicle Type: M Region: UMZINY		10)	1 X 15 (SEATED) + 0 (STANDING)	
12.1		0047658 - NQUTHU TO DUNDEE			
	FROM NQUTHU			REET, RIGHT INTO SMITH STREET INTO DUNDEE TAXI RANK AND	
12.2	FROM NQUTHU	0047664 - NQUTU TO QHUDENI TAXI RANK INTO AND ALONG R68 AND AND TU VARD ROUTE IN REVERSE.	RN RIGHT INTO P16/	3 TO P32 KWABALOYI QHUDENI AND RETURN TO NQUTHU WITH	
12.3	2207GY2207GY00047665 - SIBONGILE TO NQUTU FROM SIBONGILE ALONG L1993 INTO R68 AND PROCEED INTO NQUTHU TAXI RANK AND RETURN.				
12.4	2207GY2207GY00047666 - MABULULWANE TO NQUTU				
12.5	FROM MABULULWANE SUB TAXI RANK INTO AND ALONG D1297 INTO R68 AND PROCEED TO NQUTHU TAXI RANK AND RETURN. 2207GY2207GY20047672 - ZICOLE TO NQUTU FROM KWAMBATHA TRADING STORE INTO AND ALONG D1347, RIGHT INTO P54 AND PROCEED TO NQUTHU TAXI RANK AND RETURN ALONG THE FORWARD ROUTE IN REVERSE.				
12.6	2207GY2207GY00047673 - ST. AUGUSTINE TO NQUTU FROM AUGUSTINE'S SCHOOL INTO AND ALONG D1361,RIGHT INTO R68 AND PROCEED TO NQUTHU TAXI RANK AND RETURN ALONG THE FORWARD ROUTE IN RESERVE.				
12.7	FROM SILUTSHA		HU TAXI RANK AND F	RETURN ALONG THE FORWARD ROUTE IN RESERVE	
12.8		0047675 - HLATHI DAM TO NQUTU AM SUB RANK INTO AND ALONG R68 TO NQUTI	HU TAXI RANK AND F	ETURN ALONG THE FORWARD ROUTE IN RESERVE.	
12.9			FT INTO R68 AND PR	OCEED TO NQUTHU TAXI RANK AND RETURN ALONG THE	
12.10			NTO R68 AND PROC	EED TO NQUTHU TAXI RANK AND RETURN ALONG THE FORWARD	
12.11		0050375 - MABULULWANE TO NQUTU WANE SUB TAXI RANK INTO AND ALONG D1297	INTO R68 AND PRO	CEED TO NQUTHU TAXI RANK AND RETURN.	
12.12		0050409 - HLAZAKAZI TO NQUTHO ZI SUB TAXI RANK INTO AND ALONG D1362, INT	O R68 AND PROCEE	D TO NQUTHU TAXI RANK AND RETURN.	
12.13	2207GY2207GY0 FROM MBOKOD	0050410 - MBOKODWENI TO NQUTU WE TO NQUTHU INTO AND ALONG L1992, INTO	R68 PROCEED TO NO	QUTHU TAXI RANK AND RETURN.	
12.14	2207GY2207GY0	0050411 - GRACE SUB TO NQUTU UB RANK INTO AND ALONG P53 TO NQUTHU TA			
12.15	2207GY2207GY0	0050412 - GRACE SUB TO NZIMANDE UB RANK, INTO AND ALONG P54, INTO R34, RIG			
12.16	2207GY2207GY0	0050413 - GRACE SUB TO NZIMANDE			
12.17	2207GY2207GY0	UB RANK, INTO AND ALONG P54, INTO R34, RIG 0050414 - GRACE SUB TO MONDLO UB RANK TO MONDLO ALONG P411 AND RETUF			
12.18	FROM GRACE S	0050415 - GRACE SUB TO DUNDEE UB RANK TO DUNDEE, INTO AND ALONG P54, L HE DUNDEE TAXI RANK AND RETURN.	EFT INTO AND ALON	G P34-2, INTO P33 INTO VICTORIA STREET, RIGHT INTO SMITH	
12.19			RIGHT INTO AND ALC	NG P34-2, INTO KERK –CHURCH STREET, TO THE VRYHEID TAXI	
12.20		0050418 - GRACE SUB TO UTRECHT UB TAXI RANK, INTO AND ALONG P54, INTO R34	(P41), AND PROCEE	D TO UTRECHT, LEFT INTO UTRECHT TAXI RANK AND RETURN.	
12.21	FROM NQUTHU	0047659 - NQUTU TO NONDWENI TAXI RANK TO NONDWENI TAXI RANK ALONG M 3 DOWN PASSENGERS EN ROUTE.	IAIN ROAD (P36-2 AN	ID RETURN ALONG THE FORWARD ROUTE IN REVERSE (PICKING	
12.22	FROM NQUTHU	047669 - NQUTHU TO EMONDLO TO EMONDLO TAXI RANK ALONG P54,TURN OF FURN ALONG THE FORWARD ROUTE IN REVER		SSING WHICH BECOMES R9 PICKING UP AND DROPPING OFF EN	
12.23	FROM NONDWE	047660 - NONDWENI TO VRYHEID NI INTO ALONG P63-2,LEFT INTO R48(P59-4) AN ED INTO AND ALONG EAST STREET,LEFT INTO		NDLO - VRYHEID ROAD CROSSING WHICH IS R17, TURN LEFT INTO	

		transport Department: Transport Province of KwaZulu-Natal		GAZETTE LGKZNG46-2023-FEB REGION: ALL
1)	Application Nur	nber: APP0150778	2)	Gazette Number: LGKZNG46-2023-FEB
3)	Applicant: MB K ID NO. 50013054 Association: KL		4)	Applicant Address: P.O BOX 1783 LADYSMITH 3270
5)	Existing Licence ID NO. NOT APP	e Holder: NOT APPLICABLE PLICABLE	6)	Existing Licence Holder Address: NOT APPLICABLE
7)	Type of applicat	tion: NEW OPERATING LICENCE	8)	Operating Licence Number: LGKZN0303001225
9)	Vehicle Type: M	IINIBUS	10)	1 X 14 (SEATED) + 0 (STANDING)
11)	Region: UTHUK	ELA		
12.1	FROM APPROVE ALONG DRIEFO LOAD AND OFFI DRIEFONTEIN R MTATENI, TURN DRIEFONTEIN R OFF LOAD AND TAXI RANK. ALT STREET, TURN FROM ILLING RC NEWCASTLE RC OFFLOAD INTO DRIEFONTEIN R DRIEFONTEIN R	NTEIN ROAD, D837, TURN OFF RANJIESVLAKTE, LC COAD D837, ALONG DRIEFONTEIN ROAD, TURN LEFT INT OAD D837, ALONG DRIEFONTEIN ROAD D837, INTC OFF, LOAD AND OFF LOAD, ALONG DRIEFONTEIN IOAD, D837, TURN INTO NEWCASTLE ROAD N11, TL TURN RIGHT INTO ALFRED STREET, TURN LEFT IN RIGHT INTO LYELL STREET TAXI RANK, AND BACK DAD TAXI RANK TURN LEFT INTO ILLING ROAD, TUI DAD, ALTERNATIVELY FROM ILLING ROAD TAXI RAI DAD TAXI RANK TURN LEFT INTO ILLING ROAD, TUI DAD, ALTERNATIVELY FROM ILLING ROAD TAXI RAI DAD TAXI RANK TURN UFFT INTO ILLING ROAD TAXI RAI DAD TAXI RANK TURN UFFT INTO ILLING ROAD TAXI RAI DAD TAXI RANK TURN UFFT INTO DRIEFONTEIN D837 ROA MTATCNI TURN OFF LOAD AND OFFLOAD, ALONG OAD TURN RIGHT INTO WATERSHED AND BALDAS	DAD AND OFF LO/ O WATERSHED A DOORNHOEK, T ROAD, D837 NTS JRN LEFT INTO TI TITO CRAWSHAW I NTO MURCHISON TO ILLING ROAD RN RIGHT INTO A NK TURN RIGHT I D ALONG DRIEFC DRIEFONTEIN R KRAAL LOAD ANI JFLOAD, DRIEFC	NGOGO THROUGH DRIEFONTEIN ROAD D837, FROM NGOGO AD, ALONG DRIEFONTEIN ROAD D837 GUDLINTABN TURN OFF ND BALDASKRAAL, LOAD AND OFF LOAD AND BACK TO URN OFF LOAD AND OFF LOAD ALONG DRIEFONTEIN ROAD D837 HALINSTHALI, TURN OFF, LOAD AND OFF LOAD, ALONG HOMPSON ROAD, ALONG THOMPSON ROAD INTO ILLING ROAD, ROAD INTO LYELL STREET AND TURN LEFT INTO LYELL STREET STREET, TURN LEFT INTO KING STREET, TURN LEFT INTO LYELL LFRED STREET ALONG ALFRED STREET TURN RIGHT INTO NTO ILLING ROAD INTO THOMPSON ROAD, TURN RIGHT INTO NTO ILLING ROAD INTO THOMPSON ROAD, TURN RIGHT INTO NTO INTO NTSHALINTSHALI TURN OFF AND LOAD AND DATEIN ROAD INTO THOMPSON ROAD, TURN RIGHT INTO NTEIN ROAD INTO NTSHALINTSHALI TURN OFF AND LOAD AND DAD D837 TO DOORNHOEK TURN OFF LOAD AND OFFLOAD, ALONG D OFFLOAD BACK TO DRIEFONTEIN ROAD, TURN RIGHT INTO NRTEIN ROAD, RANJIESVLAKTE TURN OFF LOAD AND OFFLOAD

K.		transport			
2		transport		GAZETTE	
2		Department: Transport		LGKZNG46-2023-FEB	
~	Statute State	Province of KwaZulu-Natal		REGION: ALL	
1)	Application Nun	nber: APP0150782	2)	Gazette Number: LGKZNG46-2023-FEB	
3)	Applicant: NM M ID NO. 49090703		4)	Applicant Address: PO BOX 11217	
		WENDOLINS KLAARWATER TAXI OWNERS ASS.		MARIANNHILL 3601	
5)	Existing Licence ID NO. NOT APP	e Holder: NOT APPLICABLE PLICABLE	6)	Existing Licence Holder Address: NOT APPLICABLE	
7)	Type of applicat	ion: NEW OPERATING LICENCE	8)	Operating Licence Number: LGKZN1503000198	
9)	Vehicle Type: M	INIBUS TAXI	10)	1 X 9-16 (SEATED) + 0 (STANDING)	
11)	Region: DURBA	NWEST			
12.1	1 2206R62206RK00051171 - ST WENDOLINS TO PINETOWN				
	FROM APPROVED TAXI RANK IN ST WENDOLINS TURN RIGHT INTO M1 (RICHMOND ROAD) TURN LEFT INTO ABBOT FRANCIS ROAD, TURN RIGHT INTO HOSPITAL ROAD, LEFT INTO MARIANHILL HOSPITAL TAXI RANK AND BACK INTO HOSPITAL ROAD, TURN LEFT INTO ABBOT FRANCIS ROAD, TURN LEFT INTO M1 (RICHMOND ROAD) TURN LEFT INTO WESTMEAD ROAD, TURN RIGHT INTO CIRCUIT ROAD, TURN RIGHT INTO CLARK ROAD, TURN RIGHT INTO ALEXANDER ROAD, TURN LEFT INTO M1 (RICHMOND ROAD) BECOMING OLD MAIN ROAD, TURN RIGHT INTO ANDERSON ROAD STRAIGHT INTO ANDERSON TAXI RANK AND BACK TO ST WENDOLINS TAXI RANK.				
	FROM ST WENDOLINS TAXI RANK ALONG KLAARWATER ROAD TO KLAARWATER, TURN RIGHT INTO INTAKE ROAD, TURN LEFT INTO M1 (RICHMOND ROAD), TURN LEFT INTO ABBOT FRANCIS ROAD, TURN RIGHT INTO HOSPITAL ROAD, LEFT INTO MARIANHILL HOSPITAL TAXI RANK AND BACK INTO HOSPITAL ROAD, TURN LEFT INTO ABBOT FRANCIS ROAD, TURN LEFT INTO MI (RICHMOND ROAD) TURN LEFT INTO WENT INTO CIRCUIT ROAD, TURN LIGHT INTO ADBOT FRANCIS ROAD, TURN LEFT INTO MI (RICHMOND ROAD) TURN LEFT INTO WENT INTO CIRCUIT ROAD, TURN RIGHT INTO CLARK ROAD, TURN RIGHT INTO ALEXANDER ROAD, TURN LEFT INTO M1 (RICHMOND ROAD) BECOMING OLI MAIN ROAD, TURN RIGHT INTO ANDERSON ROAD STRAIGHT INTO ANDERSON TAXI RANK AND BACK TO KLAARWATER TAXI RANK AND ST WENDOLINS TAXI RANK.				
	INTO M1 (RICHM RANK AND BACH WESTMEAD ROA (RICHMOND ROA	IOND ROAD), TURN LEFT INTO ABBOT FRANCIS ROAD, TUR < INTO HOSPITAL ROAD, TURN LEFT INTO ABBOT FRANCIS AD, TURN RIGHT INTO CIRCUIT ROAD, TURN RIGHT INTO CL	n Right Road, T Jark Ro Son Ro	ROAD TO LUGANDA, TURN LEFT INTO INTAKE ROAD, TURN LEFT INTO HOSPITAL ROAD, LEFT INTO MARIANHILL HOSPITAL TAXI URN LEFT INTO M1 (RICHMOND ROAD) TURN LEFT INTO AD, TURR NGHT INTO ALEXANDER ROAD, TURN LEFT INTO M1 AD STRAIGHT INTO ANDERSON TAXI RANK AND BACK INTO	
	TURN LEFT INTO HOSPITAL TAXI INTO WESTMEA	D M1 (RICHMOND ROAD) TURN LEFT INTO ABBOT FRANCIS RANK AND BACK INTO HOSPITAL ROAD, TURN LEFT INTO A	ROAD, T BBOT FF	RN RIGHT TO THORNTREE AVENUE JOINING SAVANNA DRIVE, URN RIGHT INTO HOSPITAL ROAD, LEFT INTO MARIANHILL RANCIS ROAD, TURN LEFT INTO M1 (RICHMOND ROAD) TURN LEFT IX ROAD, TURN RIGHT INTO ALEXANDER ROAD, TURN LEFT INTO	
12.2	2206R621004R00	0048151 - ST WENDOLINS - DURBAN VIA JACOBS			
	TURN RIGHT INT QUALITY STREE	TO M1 (HIGGINSON HIGHWAY), TURN LEFT INTO SOUTH CO.	AST ROA	RN RIGHT INTO THORNTREE AVENUE JOINING SAVANNA DRIVE, D (R102) TURN LEFT INTO BARRIER LANE, TURN LEFT INTO MITH STREET, TURN RIGHT INTO WARWICK AVENUE TAXI RANK	
12.3	2206R621004R00	0048150 - ST WENDOLINS TO DURBAN			
	2.1 FROM APPR ROAD, TURN RIG RETURN.	OVED TAXI RANK IN ST WENDOLINS, TURN RIGHT INTO M1 GHT INTO MARKET ROAD, RIGHT INTO SERVICE ROAD BEHI	(RICHMO IND ENG	ND ROAD) TURN RIGHT INTO N3 TURN LEFT INTO OLD DUCHT LISH MARKET, RIGHT INTO WARWICK AVENUE RANK NO.107 AND	
	TURN LEFT INTO STREET, TURN I	O OLD DUTCH ROAD, JOINING ALICE STREET TURN RIGHT I	NTO SOI SERVICE	R, TURN LEFT INTO M1 (RICHMOND ROAD) TURN RIGHT INTO N3 DIERS WAY, RIGHT INTO PINE STREET, TURN RIGHT INTO RUSSEL ROAD TO ENGLISH MARKET, RIGHT INTO WARWICK AVENUE	
	RIGHT INTO N3,		, RIGHT	TO LUGANDA, TURN LEFT INTO INTAKE ROAD, TURN LEFT M1 TURN SERVICE ROAD BEHIND ENGLISH MARKET, TURN LEFT INTO WENDOLINS TAXI RANK.	
	SAVANNA DRIVE	E, TURN RIGHT INTO M1, TURN LEFT INTO HANS DETTMAN I FO STAPLETON ROAD, TURN RIGHT M13, TURN LEFT INTO N BEHIND ENGLISH MARKET, RIGHT INTO WARWICK AVENUE	HIGHWA N3, TURN	TO LUGANDA TURN RIGHT INTO THORNTREE AVENUE JOINING Y (M34) INTO LIMPUS ROAD, LEFT INTO (M5) UNDERWOOD ROAD, I LEFT INTO OLD DUTCH ROAD, RIGHT MARKET ROAD, RIGHT INK NO.107 AND BACK TO WELBEDATCH WEST AND ST	

		transport Department: Transport Province of KwaZulu-Natal		GAZETTE LGKZNG46-2023-FEB REGION: ALL
1)	Application Nun	nber: APP0150784	2)	Gazette Number: LGKZNG46-2023-FEB
3)	Applicant: BV M ID NO. 46081454 Association: IN		4)	Applicant Address: P O BOX 249 DANNHAUSER
5)	Existing Licence ID NO. NOT APP	e Holder: NOT APPLICABLE PLICABLE	6)	3080 Existing Licence Holder Address: NOT APPLICABLE
7)	Type of applicat	tion: NEW OPERATING LICENCE	8)	Operating Licence Number: LGKZN0103000055
9) 11)	Vehicle Type: M Region: AMAJU		10)	1 X 13 (SEATED) + 0 (STANDING)
12.1		0054548 - DANNHAUSER TO DUNDEE JSER TAXI RANK PASS STEELDRIFT ROAD PASS HA'	TTINGSPRUIT EI	NTER DUNDEE ON KARELS ROAD TO DUNDEE TAXI RANK AND
12.2	FROM DANNHAU	0054551 - DANNHAUSER TO NEWCASTLE JSER TAXI PROCEED ENTER N11, TURN RIGHT PASS I RANK AND RETURN.	S BALLENGEICH	PASS KILBARCHEN TURN LEFT, PROCEED ENTER ON ALLEN
12.3	2202BQ2202DH10054553 - DANNHAUSER TO LADYSMITH FROM DANNHAUSER TAXI RANK PROCEED ON MARIE STREET TO N11 TURN LEFT PASS SUNSET HOTEL PASS BLATBACK ENTER LADYSMITH ON ALEN ROAD TURN LEFT TO TAXI RANK AND RETURN.			
12.4	FROM DANNHAU TO PIETERS EN	TER N11, TURN LEFT PASS COLENSO PASS ESTCO	URT ON ULTRA	ASS BLATBACK LUFORE ENTER LADYSMITH TURN LEFT PROCEED CITY PASS MOOIRIVER PASS TOLLGATE PASS ALBERT STREET TO WORBAN STATION TAXI RANK AND RETURN.
12.5		0054556 - NYANYADU TO DUNDEE DU TAXI RANK TO DUNDEE PASS SHONGWE NEW MI	NE ENTERS DUM	NDEE WILSONS STREET TO TAXI RANK.
12.6		0054580 - DANNHAUSER TO VRYHEID JSER PASSES DUNDEE, PASS TAY SIDE, STRAIGHT	TO VRYHEID TA	XI RANK AND RETURN.

		transport Department: Transport Province of KwaZulu-Natal		GAZETTE LGKZNG46-2023-FEB REGION: ALL
1)	Application Nun	nber: APP0150796	2)	Gazette Number: LGKZNG46-2023-FEB
3)	Applicant: MW M ID NO. 73030757 Association: TU		4)	Applicant Address: PO BOX 2623 TUGELA FERRY
5)	Existing Licence ID NO. NOT APP	• Holder: NOT APPLICABLE LICABLE	6)	3010 Existing Licence Holder Address: NOT APPLICABLE
7)	Type of applicat	ion: NEW OPERATING LICENCE	8)	Operating Licence Number: NOTAVAILABLE
9)	Vehicle Type: M	INIBUS	10)	1 X 15 (SEATED) + 0 (STANDING)
11)	Region: UMZINY	ΆΤΗΙ		
12.1	MBANGWENI, OF WITH RETIEF, TU		EN TURN RI	A-KOPI, THEN KWAKOPI TURN RIGHT WITH P128 PASS IGHT WITH R74 STRAIGHT TO RETIEF STREET, THEN TURN LEFT TREET TO WEENEN TAXI RANK DROP OFF AND RETURN BACK
12.2				/ R33, TURN RIGHT INTO P1272 PASS SIVIVANENI PICK AND DROP, II DROP OFF AND PICK UP AND RETURN USING THE SAME ROUTE
12.3	FROM APPROVE	1052777 - TUGELA FERRY TO PIETERMARITZBURG ED TAXI RANK IN TUGELA FERRY INTO R33 PASS GREYT(SURG TAXI RANK, RETURN ALONG FORWARD ROUTE IN I		NEW HANOVER INTO OLD GREYTOWN ROAD INTO
12.4	FROM APPROVE			ASTLE PASS VOLKSRUST, STANDERTON PASS BALFOUR INTO IND RETURN ALONG THE FORWARD ROUTE IN RESERVE.
12.5		0052780 - TUGELA FERRY TO GREYTOWN ED TAXI RANK IN TUGELA FERRY INTO R33 ROADS, PASS	S KEATES DI	RIFT - INTO GREYTOWN TAXI RANK RETURN ALONG THE SAME
12.6		0052781 - TUGELA FERRY TO POMEROY D TAXI RANK IN TUGELA FERRY INTO R33 AND PROCEE	D TO POME	ROY TAXI RANK, RETURN ALONG THE SAME ROUTE.
12.7	FROM APPROVE			NEW HANOVER INTO OLD GREYTOWN ROAD INTO N3 DROP OFF IND LOAD PASSENGERS, RETURN ALONG THE FORWARD ROUTE

Image:	-
Transport REGION: ALL Year Region: Universe Region: CAZUGA Cazette Number: LGKZNG46-2023-FEB Application Number: APPD150820 Cazette Number: LGKZNG46-2023-FEB Applicant Address: PO BOX 800 HB0562089 Association: BAMBANANI TAXI ASSOCIATION(KZN) Applicant Address: PO BOX 800 HB0562089 Applicant Address: PO BOX 800 HB0562089 Statisting Licence Holder: NOT APPLICABLE Ensiting Licence Holder: NOT APPLICABLE PO BOX 800 HB056209 Yenicle Type: MINIBUS 100 1 X 15 (SEATED) + 0 (STANDING) 11 Region: UGU-OGWINI Control Park Calue Operating Licence Holder: NOT APPLICABLE 12 Zoperating Licence Holder: NOT APPLICABLE 0 Description HM074 PM LABLE 13 Region: UGU-OGWINI Column HT Marking Direce Holder: NOT AVAILABLE 0 1 X 15 (SEATED) + 0 (STANDING) 14 ZOPErating Direce HD Park MARINE DRNCE: Region Direce Park MARINE DRNCE TOWARDS SHELLY BEACH MMARAB PICK UPP DRNCE: OGUES MOSD DIP OF PI MARINE DRNCE: Region Direce Park MARINE DRNCE TOWARDS SHELLY BEACH MMARAB PICK UPP DRNCE: OGUES MOSD DIP OF PI MARINE DRNCE: Region DIP OF MARABARE DRNCE PICK UPA AD DRNCE DIP MINIBURG THAN AD PICK UPA TAN INSTRUE DRNCE TOWARDS AND AD PICK UPA TAN INSTRUE DRNCE DRNCE DI MARABARE DRNCE PICK UPA AD DRNCE DIP MINIBURG THAN AD PICK UPA TAN INSTRUE PICK UPA AD DRNCE DIP MINIBURG THAN AD PICK UPA TAN INSTRUE PICK	-
1 Application Province of NVRACULIVARIAL 11 Application APPDICAT CRX2N164-2023-FEB 31 Application Name Application Application 31 Do S60/160/26080 Application Application Application 35 Existing Licence Molder: NOT APPLICABLE 9) Valied Type: MINIBUS 10) 1 X 15 (SEATED) + 0 (STANDING) 31 Region: UGU-OGWINI 10) 1 X 15 (SEATED) + 0 (STANDING) 121 2206F621008510055171 - PORT EDWARD TO PORT SHEPSTONE ERROM TARK TURN RIGHT IN MARINE DRIVE - R01, PROCEED WITH MARINE DRIVE - DWARDS SHELLEY BEACH, MANABA PICK UP - PROVE - OLDER MOON, DROP OFF A MARINE DRIVE - R01, BROSCED WITH MARINE DRIVE - R02, DROP OFF A TO STAND PORC UP IN MARINE DRIVE - R02, DROP OFF A TO STAND PORC UP IN MARINE DRIVE - R02, DRIV	ΞB
 Applicant MR 2010 Applicant MR 2010 Applicant MR 2010 Applicant MC 2011 Applicant MC 2011 Applicant MC 2011 Applicant MC 2011 Charles MARGATE Existing Licence Holder: NOT APPLICABLE Existing Licence Holder: NOT APPLICABLE Type of application: NEW OPERATING LICENCE Operating Licence Number: NOT AVAILABLE Type of application: NEW OPERATING LICENCE Operating Licence Number: NOT AVAILABLE Type of application: NEW OPERATING LICENCE Operating Licence Number: NOT AVAILABLE Type of application: NEW OPERATING LICENCE Contrast RAWS TURN TIGHT IN MARINE DRIVE - R81, PROCEED WITH MARINE DRIVE TOWARDS SHELLEY BACH, MANABA PICK UP / DRIVE - GOLDE MICH. MARINE DRIVE - R81, PROCEED WITH MARINE DRIVE TOWARDS SHELLEY BACH, MANABA PICK UP / DRIVE - GOLDE MICH. MARINE DRIVE - R81, PROCEED WITH MARINE DRIVE - PC / DRIVE - R81, PROCEED WITH MARINE DRIVE - PC / DRIVE - R81, PROCEED WITH MARINE DRIVE - PC / DRIVE - R81, PROCEED WITH MARINE DRIVE - PC / DRIVE - R81, PROCEED WITH MARINE DRIVE - PC / DRIVE - R81, PROCEED WITH MARINE DRIVE - PC / DRIVE - R81, PROCEED WITH MARINE DRIVE - PC / DRIVE - R81, PROCEED WITH MARINE DRIVE - PC / DRIVE - R81, PROCEED WITH MARINE DRIVE - DRIVE - R81, PROCEED WITH MARINE DRIVE - DRIVE - R81, PROCEED WITH MR R81, PROCEED PROCEED A PROCEED A WITH R81, PROCEED PROCEED A PROCEED A WITH R81, PROCEED PROCEED A PROCEED A WITH R81, PROCEED PROCEED PROCEED A WITH R81, PROCEED PROCEED A WI	
ID No. 580418045098 P.O. BOX 840 Association: BMBRANNI TXXI ASSOCIATION(KZN) MARGATE 3 Existing Licence Holder: NOT APPLICABLE (a) 10 NO. NOT APPLICABLE (a) 11 Type of application: NEW OPERATING LICENCE (a) Operating Licence Number: NOTAVAILABLE 11 Regin: UGU-OSWINI (b) 11 X 15 (SEATED) + 0 (STANDING) 121 2208FG21008510055171 - PORT EDWARD TO PORT SHEPSTONE FROM TXXI RANK TURN RIGHT IM MARINE DRIVE - RBI, RROCEDD WITH MARINE DRIVE TOX WARDS SHELLEY BEACH, MANABA PICK UP / DRIVE, GOLD WITH MARINE DRIVE TOX WARDS SHELLEY BEACH, MANABA PICK UP / DRIVE, GOLD WARD, DROP OFF AT ST / MORT DRIVE TORY SHEPSTONE 122 2208FG21008510055171 - PORT EDWARD TO PORT SHEPSTONE FROM TXXI RANK TURN RIGHT IM MARINE DRIVE - PROS SHEED WITH MARINE DRIVE PICK UP AND DROP OFF AT ST / MORT DRIVE TORY SHEPSTONE 122 2208FG2007A0104661 - PORT EDWARD TO PORT EDWARD MORD OFF AT HER ROBOT TURN REFT TURN RIGHT TO THE ROBOT TURN REFT TURN RIGHT TO AND RANG PICK UP AND DROP OFF AT MUNKTER PROCEED WITH HARNE DRIVE PICK UP AND DROP OFF AT MUNKTER TRUE WOORD TO THA ALGAR PICK UP AND DROP OFF AT MUNKTER TURN RIGHT TO THE ROBOT TURN RIGHT TO ARAK ROAD TURN REFT TURN RIGHT TO ARAK ROAD TURN RIGHT TO THE ROBOT TURN RIGHT TO THE ROBOT TURN RIGHT TO ARAK ROAD TURN REST TURN RIGHT TO ARAK ROAD TURN REST TURN RIGHT TO ARAK ROAD TORORD REST ROLE AND ROPOCEED WITH MARINE DRIVE TO ARAK ROAD ROBOT F	
Systems Existing Lieence Holder: NOT APPLICABLE e) Existing Lieence Holder: Address: NOT APPLICABLE 7) Type of application: NEW OPERATING LICENCE 9) Operating Lieence Holder: NOT APPLICABLE 9) Vehicle Type: MINEUS 10) 1 X 15 (SEATED) + 0 (STANDING) 111 Region: UGU-OGWINI 12 X 15 (SEATED) + 0 (STANDING) 121 2206F62000510055171 - PORT EDWARD TO PORT SHEPSTONE 10) 1 X 15 (SEATED) + 0 (STANDING) 121 2206F62000510052171 - PORT EDWARD TO PORT SHEPSTONE 100 1 X 15 (SEATED) + 0 (STAND DROP OFF AISTE) 122 2206F62000510005171 - PORT EDWARD SHEL'Y BEACH TO PORT SHEPSTONE 1100 1 X 15 (SEATED) + 0 (STAND DROP OFF AISTE) 122 2206F620070114011 FOR HARZEL PORT DORT SHEPSTONE 1100 1 X 15 (SEATED) + 0 (STAND BROP OFF AISTE) 122 2206F62070014361 - PORT BAVEZ PORT SHEPSTONE 1200 FORT BAND BROP OFF AISTEN HARZEL PORT DORT SHEPSTONE 1200 FORT BAND BROP OFF AISTEN HARZEL PORT DORT SHEPSTONE 124 2206F62070014361 - PORT EDWARD DORT DORT SHEPSTONE 1000 FORT BAND BROP OFF AISTEN HARZEL PORT DORT SHEPSTONE 124 2206F620700149600 FORT DORT SHEPSTONE 1000 FORT BAND BROP OFF AISTEN HARZEL PORT DORT SHEPSTONE 124 22	
 Vehicle Type: MINIBUS 10) 1 X 15 (SEATED) + 0 (STANDING) Region: UGU-OCWINI 12.1 2206FG21008510055171 - PORT EDWARD TO PORT SHEPSTONE FROM TAXI RANK TURN RIGHT IN MARINE DRIVE - NONCO EUS STOP UVONCO - MARINE DRIVE PICKU P AND DROP OFF ATST. I DRIVE - GOLDEN MOON, DROP OFF IN MARINE DRIVE - WONCO EUS STOP UVONCO - MARINE DRIVE PICKU P AND DROP OFF ATST. I WITH MARINE DRIVE, STOP AND DROP OFF AT PORT SHEPSTONE TO PORCEED WITH MARINE DRIVE PICKU P AND DROP OFF ATST. I WITH MARINE DRIVE, STOP AND DROP OFF AT PORT SHEPSTONE TECHNIKON PROCEED WITH MARINE DRIVE-PICKU P AND DROP OFF AT WITH MARINE DRIVE, STOP AND DROP OFF AT PORT SHEPSTONE TECHNIKON PROCEED WITH THE RST. UNR RIGHT TO TAN BRANK TO WITH MARINE DRIVE, STOP AND DROP OFF AT PORT SHEPSTONE TECHNIKON PROCEED WITH THE RST. UNR RIGHT TO WITH MARINE DRIVE, STOP AND DROP OFF AT PORT SHEPSTONE TOWNE WITH PORT SHEPSTONE TAXI RANK SAME ROUTE BAC 2006/2026740019428 - PORT EDWARD TO PORT SHEPSTONE 12.2 2206FG2005021 AND TAXI RANK TURN RIGHT TO THE ROBOT AT THE ROBOT TURN LEFT TO RIT AND PROCEED TOWARDS SALLAUEER PEC PICKU P AND DROP OFF AMINISTER, PROCEED TO TARES DROVED OFF JUND BROP OFF AND DROP OFF MARINA BEACH PROCEED TOWARDS SALLAUEER PEC PICKU P AND DROP OFF AMINISTER, PROCEED TO SHELPGATONE 12.2 2206FG2005015 AND TURN RIGHT WITH ALFORD TO RIS HEPSTONE TAXI RANK SAME ROUTE BACKTO PORT SHEPSTONE TAXI RANKE SHELP ACROSS WITH MARINE DRIVE, UVONGO PUCKU P AND DROP OFF JUND ROOT OFF MARINA BEACH PROCEED TOWARDS SALLAUEER PEC PICKU P AND DROP OFF AMINISTER, PROCEED TO SHELPGATE PHISTATE HE SPIRO PROLED JUNT HOT TAXI RANK SAME ROUTE BACKTO PORT SHEPSTONE T ROOM DRANKE SHELPGATONIS SHELPGATE RIS TAXI RANK SAME ROUTE BACKTO PORT HE DWARD SHELPGATE PROCEED AND HAR DRIVE PICKU P AND DROP OFF AT TAXI RANK SAME ROUTE BACKTO PORT EDWARD FOR DEAD AND DRAP OFF AT TAXI RANK SAME ROUTE BACKTO PORT EDWARD SHELE STONE T ROOM DROPOTED WITH MARINE BRIVE PICKU PAND DROPO OFF SUTHIRBOOM PROCEED	
 11) Region: UGU-OGWINI 12.1 2208F02100551005171 - PORT EDWARD TO PORT SHEPSTONE 12.1 2208F02100551005171 - PORT EDWARD TO PORT SHEPSTONE 12.1 SEA PROCEED MARINE DRIVE RIGHT IN MARINE DRIVE - INCINC BUS STOP UVOROG - MARINE DRIVE TOKU UP AND DROP OFF 2 SNE USE AP ROCEED MARINE DRIVE RIGHT OWNERD SHELL YEACH, STOP AT ADRIE PSREW MARINE DRIVE AT PICK UP AND DROP OFF 2 SNE WITH MARINE DRIVE, STOP AND DROP OFF AT PORT SHEPSTONE 12.2 2026F02200F00194261 - PORT EDWARD TO PORT SHEPSTONE 12.3 2026F02200F00194261 - PORT EDWARD TO PORT SHEPSTONE 12.4 PORT EDWARD TO PORT SHEPSTONE 12.5 2026F02200F00194261 - PORT EDWARD TO PORT SHEPSTONE 12.6 PORCEED WITH MARINE DRIVE UWORAD SKUT MARINE DRIVE TO MANABA PICK UP AND DROP OFF AND PROCEED TOWARDS MALMARER PIC DROP OFF MARINA BACH PROCEED TOWARDS SKUTHARCOM BUS STOP. IFCK UP AND DRAPO CFE TO TRAFLOAR PICK UP AND DRAPO CFE AND PROCEED TOWARDS MALMARER PICK ALFORD ROAD AND TURN RIGHT WITH ALFORD TO R020, PROCEED WITH RED WITH	3LE
 1.1. 200FG21008510055171 - PORT EDWARD TO PORT SHEPSTONE 1.1. 200FG21008510055171 - PORT EDWARD TO PORT SHEPSTONE 1.1. 200FG21008510055171 - PORT EDWARD CRIVE - R61, PROCEED WITH MARINE DRIVE TOWARD SHELLEY BEACH, MANABA PICK UP J DRIVE - GOLDEN NOON DROP OFF AN MARINE DRIVE - R61, PUXONGO BUS STOP LYONGO - MARINE DRIVE PICK UP AND DROP OFF AT ST. I. SREA PROCEED MARINE DRIVE R61 TOWARDS SHELLY BEACH, STOP AT ARRIE SPIES MARINE DRIVE PICK UP AND DROP OFF AT MCDONALDS FARM, STOP AND DROP OFF AT IN MARINE DRIVE ICLD DRIVE'NIN, PROCEED WITH HARINE DRIVE-PICK UP AND DROP OFF AT MCDONALDS FARM, STOP AND DROP OFF AT THE COMERS TREET TURN RIGHT TO LUBART R60 MITERSECTION, TURN LEFT IN BAZELY FRAD, DURA USE DESTINE 1.2. 200FG2200FA0194327 - PORT EDWARD TO PORT SHEPSTONE TECHNIKON PROCEED WITH HERET. TURN RIGHT TO LUBART R60 MITERSECTION, TURN LEFT IN ROZELY FRAD, DURA USE DESTINE 1.2. 200FG2200FA0194327 - PORT EDWARD TO PORT SHEPSTONE 1.2. 200FG220FA0194327 - PORT EDWARD SOUTHBROOM BUS STOP PICK UP AND DROP CPECED TO SHELLY BEAD MITERSECTION. TURN LEFT IN MISSING PROCEED TO THE R08DT TURN LEFT TO R61 AND PROCEED TOWARDS SAN LAMEER PIC DROV OFF MARINA BEACH PROCEED TO TOWARDS SOUTHBROOM BUS STOP PICK UP AND DROP CPECED TO SHELLY BEAD THERE. TURN RIGHT HIN BL, TURN ALFORD AND NROP OFF AT MUNSTER, PROCEED TO THAR ALFORD TO REAL PARD BROP ET UX WANDA BAP (KU P AND DROP OFF, AT MUNSTER, LEFT IN TO CORNNER R0AD TURN RIGHT IN MECATINE TAWINA MARINE TO MANABA PICK UP AND DROP OFF, PROCEED TO SHELLY BEAD TO THE DEVENDE DROV LEFT MARALE SPICK UP AND DROP OFF AT MUNSTER, PROCEED TO SHELEY TURN RIGHT MARALE BRIVE TOWARD AT ST MICHAELS, PROCEED TO SHELLY BEAD TO PART EDWARD TURN RIGHT MARANE BRIVE TO WANDA BAP (KU P AND DROP OFF AT STOP, PROCEED TO SHELEY MEAND AT ST MICHAELS, PROCEED TO SHELLY BEAD TO PART EDWARD TURN RIGHT MARANE BARE CRUE BACK TO MARADE AND TO PART EDWARD SHELS MARANE DAND REDVE PROCEED TO SHELEY MEAND AT ST MICHAELS, PROCEED TO SHELEY	
 FROM TAXI RANK TURN RIGHT IN MARINE DRIVE - B61, PROCEED WITH MARINE DRIVE TOWARDS SHELLEY BEACH, MANABA PICK UP AND DROP OFF AT SILTS. BYNNE - GOLEEM MOON, DROP OFF IN MARINE DRIVE - LVONGO BUS STOP UVONGO - MARINE DRIVE PICK UP AND DROP OFF AT SILTS. SYNTH-MARINE DRIVE, DRIVE TOWARDS DRIVE - LVONGO BUS STOP UVONGO - MARINE DRIVE PICK UP AND DROP OFF AT SILTS. MICHARDE DRIVE, DRIVE TOWARDS DRIVE - MARINE DRIVE PICK UP AND DROP OFF AT DRIVE TO CONRES TREVET. JURN RIGHT IN UDART NOW IN THE RESTONE TECHNIKON PROCEED WITH THE RAT. TURN RIGHT AT QUARRY ROM. SHEPSTONE, TURN LEFT IN ROZEL PORT EDWARD TO PORT SHEPSTONE TECHNIKON PROCEED WITH HIGHT IN MCARTHUR STREET. TURN RIGHT AT QUARRY ROM. SHEPSTONE, TURN LEFT IN RYDER STREET ACROSS NELSON MANDELA DRIVE INTO PORT SHEPSTONE TAXI RANK SAME ROUTE BAC SHEPSTONE, TURN LEFT IN RYDER STREET ACROSS NELSON MANDELA DRIVE INTO PORT SHEPSTONE TAXI RANK SAME ROUTE BAC PROM PORT EDWARD TAXI RANK TURN RIGHT TO THE ROBOT AT THE ROBOT TURN LEFT TO R61 AND PROCEED WITH R61 TOWARDS PICK UP AND DROP OFF AT MUNSTER, FROCEED TO TRAFAGAR PICK UP AND DROP OFF. AND PROCEED TO STRUCKED STRUCKED STRUCKED TO STRUCKED TO STRUCKED STRUCKED TO STRUCKED TO STRUCKED STRUCKED TO STRUCKED STRUCKED STRUCKED STRUCKED STRUCKED TO	
 DRIVE - GOLDEN MOON, DROP OFF IN MARINE DRIVE - UVONGO BUS STOP UVONGO - MARINE DRIVE PICK UP AND DROP OFF AT 57.11 SEA PROCEED MARINE DRIVE REI TOWARDS SHELLY BEACH, STOP AT ABRIE SPESE MARINE DRIVE PICK UP AND DROP OFF ZONE WITH MARINE DRIVE - STOP AND DROP OFF AT 50.11 ZOBFG2206FA0015420 - PORT EDWARD TO PORT SHEPSTONE TEXHIKON PROCEED WITH THE REI - TUNN ILEFT IN RYDER STREET ACROSS NELSON MANDELA DRIVE INTO PORT SHEPSTONE TAXI RANK SAME ROUTE BAC Z208FG2206FA0015420 - PORT EDWARD TO PORT SHEPSTONE FROM PORT EDWARD TAXI RANK TURN RIGHT TO THE ROBOT. AT THE ROBOT TURN LEFT TO R61 AND PROCEED WITH R61 TOWARDS SAN LAMEER PROCEED TO TRAFALGAR PICK UP AND DROP OFF AND PROCEED TOWARDS SAN LAMEER PROCEED TO TRAFALGAR PICK UP AND DROP. PROCEED TOWARDS SAN LAMEER PROCEED TO TRAFALGAR PICK UP AND DROP. PROCEED TOWARDS SAN LAMEER PROCEED TO TRAFALGAR PICK UP AND DROP. PROCEED TO TRAGH TWITH R61, TURN ALFORD ROAD BAD TURN RIGHT TO THAR DRAFT TO PICK UP AND DROP. PROCEED TO TRAGH TWITH REITO TO R52, PROCEED WITH R51, TURN ALFORD ROAD AND TURN RIGHT WITH ALFORD TO R52, PROCEED WITH R52 MARINE DRIVE TO AMABA PICK UP AND DROP. PROCEED TO TAKAGA SAN LAMEER RIVE TO ANA TO TOR PROCEED TO TAKAGA SAN LAMEER RIVE TO ANA TO TOR TRAGH TWITH ALFORD TO R52, PROCEED WITH MARNE DRIVE TOWARD SAN LAMEER RIVE TO ANA TO TOR TRAGH TWITH R51, TURN ALFORD ROAD AND TURN RIGHT ALFORD AVAID AND DROP. PROCEED TO TRAGH TWITH MARNE TO REITON TO ANA TAR RIVE REITON TO ANA TAR RIVE TO ANA TAR RIVE RIVE WAND TRAGH TWITH R51, TURN LEFT TO ANA TAR RIVE WAND TOR TO R52, PROCEED TO TA MARDA PICK UP AND DROP OFF AND TAKE TARAHK AME ROAD TOWARDS TO ANT TAR TAR RAYK TWIN MARNE THE REITON TO ANA TAR RIVE REITON TO ANA TAR RIVE REITON TO RAMEA RAY AND TRAGH TWITH MARNE DRIVE TOWARD SAN LAMEER PROCEED AND THE READ TOWARDS AND TANDELA AND PROP OFF AT SAN LAMEER PROCEED AND THE RAY AND DROP OFF AT SAN LAMEER RIVE TO AND TARA RAYA TO ANA TARA RAYA TO RAND TANO TARA TAR AND TAND TARA RAYA TO RAND RAN	
 FROM PORT EDWARD TAXI RANK TURN RIGHT TO THE ROBOT. AT THE ROBOT TURN LEFT TO R61 AND PROCEED WITH R61 TOWARDS SAN LAMEER PICK UP AND DROP OFF AT NAD PROCEED TOWARDS SAN LAMEER PICK UP AND DROP. PROCEED TO SHELLY BEACH STOP AT ARPR SPIES PICK UP AND DROP OFF F VICINALES PICK UP AND DROP OFF PICK TAT DUARNE DRIVE TOWARD DENTIFY ROAD INTERSECT DO SHELLY BEACH STOP AT ARPR SPIES PICK UP AND DROP OFF F PICK TAT DUARNE ROAD INTERSECT DENTIFY ROAD SHELLY DEACH TO PORT FERONE TECHNIKON PROCEED WITH R61 TAT DUARNE ROAD INTERSECT DEDTIFY TO CONSPILE PICK TO PORT SHEPSTONE TAXI RANK SAME ROUTE BACK TO PORT EDWARD. (CHANGE OF POINT) AS PER THE DECISION OF THE BOARD. 12.3 2206FG2206EZ00055162 - MARGATE TO PORT EDWARD TO PORT SHEPSTONE TAXI RANK SAME ROUTE BACK TO PORT EDWARD.(CHANGE OF POINT) AS PER THE DECISION OF THE BOARD. 12.4 2206FG2206EZ00055162 - MARGATE TO PORT EDWARD THE PICK UP AT VILLA DEL SOL TURN RIGHT ALFORD AVENUE 61 - TURN LEFT F ROAD PROCEED ALION R620 TOWARDS PORT EDWARD.(CHANGE SO TOWARDS PORT EDWARD, PROCEED ALION R620 TOWARDS TAXI RANK SAME ROUTE BACK TO PORT TEDWARD. CHANGE PROCEED ON THE R020 PICK UP AND DROP OFF AT TIRALGAR PICK UP AND DROP OFF AT MINALE PICK UP AND DROP OFF AT TIRALGAR PICK UP AND DROP OFF AT DIRAL PICK UP AND DROP OFF AT DIRAL PICK UP AND DROP OFF AT DIRAL PICK UP AND DROP OFF AT DIRALGAR PICK UP AND DROP OFF AT DIRALGAR	ST. MICHAEL-ON- DNE PROCEED F AT OLD ROAD N DENNIS
 PICK UP AND DROP OFF AT MUNISTER, PROCEED TO TRAFALGAR PICK UP AND DROP OFF AND PROCEED TOWARDS SAN LAMEER PIC UP AND DROP. PROCEED TOWARDS SAN LAMEER PICK UP AND DROP. PROCEED TOWARDS SAN LAMEER PICK UP AND DROP. PROCEED TOWARDS SAN LAMEER PICK UP AND DROP. PROCEED TOWARDS AND THE AND RUCK UP AND DROP. PROCEED TO SHELLY BEACH STOP AT ABRI SPIES PICK UP AND DROP. PROCEED TO SHELLY BEACH STOP AT ABRI SPIES PICK UP AND DROP OFF, PROCEED TO SHELLY BEACH STOP AT ABRI SPIES PICK UP AND DROP OFF, PROCEED TO SHELLY BEACH STOP AT ABRI SPIES PICK UP AND DROP OFF, PROCEED TO SHELLY BEACH STOP AT ABRI SPIES PICK UP AND DROP OFF, PROCEED TO SHELLY BEACH STOP AT ABRI SPIES PICK UP AND DROP OFF, PROCEED TO SHELLY BEACH STOP AT ABRI SPIES PICK UP AND DROP OFF, PROCEED THE DWARD CHANGE OF POINT) AS PER THE DECISION OF THE BOARD. PORT SHEPSTONE TC: NINKON PROCEED WITH REIT UR RIGHT IN DENNIS SHEPSTONE TC: NINKON PROCEED WITH REIT DENNIS SHEPSTONE TC: NINKON PROCEED WITH AGUNTA RIGHT ALFORD AVENUE 61 - TURN LEFT TO PORT EDWARD. 12.3 2206F 2206E 20055162 - MARGATE TO PORT EDWARD PROM DARGATE TAXI RAWK TURN LEFT TO PORT EDWARD PROMD PROCEED WITH TOLL THROUGH SOUTHBHROOM,PICK UP AND DROP OFF SOUTHBROM,PROCEED ALONG RE20 TOWARDS FOR EDWARDS TRAFLGAR,PICK AD DROP OFF AT TRAFLGA THE RE20 TOWARDS TRAFLGAR,PICK AD DROP OFF AT TRAFLGA THE RE20 TOWARDS TRAFLGAR,PICK AD DROP OFF AT TRAFLGA THE RE20 TOWARDS STRAFLER PICK UP AND DROP OFF AT TRAFLGA THE RE20 TOWARDS STRAFLER PICK UP AND DROP OFF AT TRAFLGA THE RE20 TOWARDS STORE. TOWARDS STRAFLE ROAD DRAME ROAD ENVORABLY THE REAV TOWARDS TRAFLER ROAD PROCEED ON THE RE20 TOK UP AND DROP OFF AT ZINGOLWEN. 2206F 2206F 200055163 - 2. PORT EDWARD TAXI RAWK SAME ROUTE DRAFL ROAD, PROCEED ALONG BRAEMAR ROAD TOWARD TAXI RAWK PROAD - TAXI RAWK PROAD - TAXI RAWK PROAD - TAXI RAWK PROAD - TAXI RAWK PROAD PROCEED NO THE RE20 TOK UP AND DROP OFF AT ZINGOLWEN. 2206F 2206F 200055163 - 2. PORT EDWARD TAXI RAWK SAME ROUTE DRACE ROAD	
 FROM MARGATE TAXI RANK TURN LEFT TO MARINE DRIVE.PICK UP AT VILLA DEL SOL,TURN RIGHT ALFORD AVENUE 61 - TURN LEFT F ROAD PROCEED WITH TOLL THROUGH SOUTHBHROOM.PICK UP AND DROP OFF SOUTHBROOM.PROCEED ALONG R820 TOWARDS PO EDWARD.PICK UP AND DROPOFF AT SAN LAMEER, PROCEED ON THE R620 TOWARDS TRAFAGAR,PICK AND DROP OFF AT TRAFAGAR THE R620 TOWARDS MUNSTER.PICK UP AND DROP OFF AT MUNSTER, PROCEED ON THE R620 PICK UP AND DROP OFF AT IZINGOLWE OFF.PROCEED R620 TOWARDS PORT EDWARDS SAME ROUTE BACK TO MARGATE. 2206FG2206FK00055163 - 2. PORT EDWARD JZINGOLWENI/BRAEMER/MARGATE ROUTE. FROM BRAEMAR ROAD, IZINGOLWENI, PORT EDWARD, TURN LEFT INTO BRAEMAR ROAD, PROCEED ALONG BRAEMAR ROAD TOWARD IZINGOLWENI, TURN RIGHT - GRAVEL ROAD BRAEMAR/ NZIMANDE ROAD, ENKOKENI STORE-DROP OFF AND PICK UP. PROCEED ALON ROAD. ENKOMENI TOWARDS XIMANDE, PROCEED ALONG PASS ENTABENI SCHOOL, PROCEED SOMBISI STORE. TURN LEFT D661 TO PROCEED TO BAMBULA TAXI RANK TONGAAT ROAD TOWARDS PORT EDWARD PROCEED PAST TONGASI SCHOOL, TONGASI TAXI RAN ROAD TURN RIGHT TOWARDS PORT EDWARD TAXI RANK SAME ROUTE BACK. 2206FG2206FG00055164 - PORT EDWARD TO WOZA FROM PORT EDWARD TAXI RANK TURN RIGHT INTO MAIN ROAD ROBOTS PROCEED R61 TOLL TOWARDS MARGATE, PROCEED R61 PA BEACH, TURN LIEFT TOWARDS IZINGOLWENI, NZIMAKWE ROAD - TAR ROAD PROCEED TO THE OLD MUNSTER ROAD - MUNSTER SHOF TURN RIGHT INTO IZINGOLWENI, RAAVEL ROAD PASS JERICO STORE, PICK UP AND DROP OFF AT GATE STORE, TONGASI ROAD D1099 D0861 - WOZA ROAD PROCEED STRAIGHT ALONG WOZA / NZIMAKWE ROUTE. 2206FG220BG00194259 - PORT EDWARD TO WOZA / NZIMAKWE ROUTE. FROM PORT EDWARD TAXI RANK TURN RIGHT INTO MAIN ROAD ROBOT, PROCEED R61 TOLL TOWARDS MARGATE , PROCEED R61 PA TURN RIGHT INTO IZINGOLWENI, NZIMAKWE ROAD - TAR ROAD, PROCEED TO MUNSTER ROAD 7/MUNSTER SHOPPING CENTRE INTO IZINGOLWENI GRAVEL ROAD PASS JERICO STORE PICK UP AND DROP OFF AT GATE STORE, TONGASI ROAD D1097, TURN RIGHT INTO MAIN ROAD ROBOT, PROCEED TO MUNSTER ROAD 7/MUNSTER	PICK UP AND JRN LEFT TO F AT MANABA BUS P AND DROP OFF VARDS MC SECTION TURN E TURN LEFT IN
 ROAD,PROCEED WITH TOLL THROUGH SOUTHBHROOM,PICK UP AND DROP OFF SOUTHBROOM,PROCEED ALONG R820 TOWARDS PO EDWARD,PICK UP AND DROPOFF AT SAN LAMEER,PROCEED ON THE R820 TOWARDS TRAFALGAR,PICK AND DROP OFF AT TRAFALGA OFF,PROCEED R620 TOWARDS PORT EDWARD SAME ROUTE BACK TO MARGATE. 2206FG2206FK00055163 - 2. PORT EDWARD /IZINGOLWENI/BRAEMER/MARGATE ROUTE. FROM BRAEMAR ROAD, IZINGOLWENI, PORT EDWARD, TURN LEFT INTO BRAEMAR ROAD, PROCEED ALONG BRAEMAR ROAD TOWARD NEW YOU AND SAME ROAD, IZINGOLWENI/BRAEMER/MARGATE ROUTE. FROM BRAEMAR ROAD, IZINGOLWENI, PORT EDWARD, TURN LEFT INTO BRAEMAR ROAD, PROCEED ALONG BRAEMAR ROAD TOWARD IZINGOLWENI, TURN RIGHT - GRAVEL ROAD BRAEMAR/ NZIMANDE ROAD, ENKONENI STORE-DROP OFF AND PICK UP, PROCEED ALONG ROAD-ENKOMENI TOWARDS PORT EDWARD AT ROAD TOWARDS PORT EDWARD PROCEED PAST TONGASI SCHOOL, TONGASI TAXI RAN ROAD TURN RIGHT TOWARDS PORT EDWARD TAXI RANK SAME ROUTE BACK. 2206FG2206F000055164 - PORT EDWARD TO WOZA FROM PORT EDWARD TAXI RANK TURN RIGHT INTO MAIN ROAD ROBOTS PROCEED R61 TOLL TOWARDS MARGATE, PROCEED R61 PA BEACH, TURN LEFT TOWARDS IZINGOLWENI, NZIMAKWE ROAD - TAR ROAD PROCEED R61 TOLL TOWARDS MARGATE, PROCEED R61 PA BEACH, TURN LEFT TOWARDS IZINGOLWENI, NZIMAKWE ROAD - TAR ROAD PROCEED R61 TOLL TOWARDS MARGATE, PROCEED R61 PA BEACH, TURN LEFT TOWARDS IZINGOLWENI, NZIMAKWE ROAD - TARR ROAD PROCEED R61 TOLL TOWARDS MARGATE, ROACE AND - TURN RIGHT INTO ZINGOLWENI RAVEL ROAD PASS JERICO STORE, PICK UP AND DROP OFF AT GATE STORE, TONGASI ROAD 10197 D0861 · WOZA ROAD PROCEED STRAIGHT ALONG WOZA ROAD, TURN LEFT TO PORT EDWARD TAXI RANK. 2206FG2208GG00194259 - PORT EDWARD TAXI RANK TURN RIGHT INTO MAIN ROAD ROBOT, PROCEED R61 TOLL TOWARDS MARGATE, ROCEED R61 PA TURN RIGHT TRYNCIAL ROAD PASS JERICHO STORE PICK UP AND DROP OFF AT GATE STORE, TONGASI ROAD D1097, TURN RIC WOZA ROAD, PROCEED STRAIGHT ALONG WOZA ROAD, PROCEED R61 TOLL TOWARDS MARGATE, SHOPPING CENTRE INTO IZINGOLWENI GRAVEL ROAD PASS JERICHO	
 FROM BRAEMAR ROAD, IZINGOLWENI, PORT EDWARD, TURN LEFT INTO BRAEMAR ROAD, PROCEED ALONG BRAEMAR ROAD TOWARD IZINGOLWENI, TURN RIGHT - GRAVEL ROAD BRAEMAR / NZIMANDE ROAD, ENKONENI STORE-DROP OFF AND PICK UP, PROCEED ALON ROAD - ENKOMENI TOWARDS NZIMANDE, PROCEED ALONG PASS ENTABENI SCHOUL, PROCEED SOMBISI STORE, TURN LEFT D861 TO PROCEED TO BAMBULA TAXI RANK TONGAST ROAD TOWARDS PORT EDWARD PROCEED PAST TONGASI SCHOOL, TONGASI TAXI RANK ROAD TOWARDS PORT EDWARD TAXI RANK TONGASI TAXI RANK SAME ROUTE BACK. 12.5 2206FG200650164 - PORT EDWARD TO WOZA FROM PORT EDWARD TAXI RANK SAME ROUTE BACK. 12.6 2206FG200650164 - PORT EDWARD TO WOZA FROM PORT EDWARD TAXI RANK TINTO MAIN ROAD ROBOTS PROCEED TO THE OLD MUNSTER ROAD – MUNSTER SHOP TURN RIGHT INTO IZINGOLWENI (RAVEL ROAD PASS) JERICO STORE, PICK UP AND DROP OFF AT GATE STORE, TONGASI ROAD D1097 D0861 - WOZA ROAD PROCEED STRAIGHT ALONG WOZA ROAD, TURN LEFT TO PORT EDWARD TAXI RANK TURN RIGHT INTO MAIN ROAD ROBOTS PROCEED TO THE OLD MUNSTER SHOP ING CENTRE INTO IZINGOLWENI. RAVEL ROAD PASS JERICO STORE, PICK UP AND DROP OFF AT GATE STORE, TONGASI ROAD D1097 D0861 - WOZA ROAD PROCEED STRAIGHT ALONG WOZA ROAD, TURN LEFT TO PORT EDWARD TAXI RANK. 12.6 2206FG220BGG00194259 - PORT EDWARD TO WOZA / NZIMAKWE ROUTE. FROM PORT EDWARD TAXI RANK TURN RIGHT INTO MAIN ROAD ROBOT, PROCEED R61 TOLL TOWARDS MARGATE, PROCEED R61 PA TURN LEFT TOWARDS IZINGOLWENI. NZIMAKWE ROAD - TARR ROAD, PROCEED OFF AT GATE STORE, THONGASI ROAD D1097, TURN RICH INTO IZINGOLWENI. GRAVEL ROAD PASS JERICHO STORE PICK UP AND DROP OFF AT GATE STORE, THONGASI ROAD D1097, TURN RICH INTO IZINGOLWENI. GRAVEL ROAD PASS JERICHO STORE PICK UP AND DROP OFF AT GATE STORE, THONGASI ROAD D1097, TURN RICH ROAD, TROCEED STRAIGHT ALONG WOZA ROADD, TURN RICH PROVED DI DONO TORE PICK UP AND DROP OFF AT GATE STORE. THONGASI ROAD D1097, TURN RICH ROAD SCILIMA AND MARGATE TAXI RANK. TOWARDS XOLO ROUTE TRIBAL AREA, PORT EDWARD I XIN RICH TO NARGAS GUILMA AND M	S PORT LGAR PROCEED ON
 IZINGOLWENI, TURN RIGHT - GRAVEL, ROAD BRAEMAR'I NZIMANDE ROAD, ENKONENI STORE-DROP OFF AND PICK UP, PROCEED ALON ROAD- ENKOMENI TOWARDS NZIMANDE, PROCEED ALONG PASS ENTABENI SCHOOL, PROCEED SOMBISI STORE, TURN LEFT D861 TO PROCEED TO BAMBULA TAXI RANK TONGAAT ROAD TOWARDS PORT EDWARD PROCEED PAST TONGASI SCHOOL, TONGASI TAXI RAN ROAD TURN RIGHT TOWARDS PORT EDWARD TAXI RANK SAME ROUTE BACK. 2206FG2206FQ00055164 - PORT EDWARD TO WOZA FROM PORT EDWARD TAXI RANK TURN RIGHT INTO MAIN ROAD ROBOTS PROCEED R61 TOLL TOWARDS MARGATE, PROCEED R61 PA BEACH, TURN LEFT TOWARDS IZINGOLWENI, NZIMAKWE ROAD - XAR ROAD PROCEED TO THE OLD MUNSTER ROAD – MUNSTER SHOP TURN RIGHT INTO IZINGOLWENI GRAVEL ROAD PASS JERICO STORE, PICK UP AND DROP OFF AT GATE STORE, TONGASI ROAD D1097 D0861 - WOZA ROAD PROCEED STRAIGHT ALONG WOZA ROAD, TURN LEFT TO PORT EDWARD TAXI RANK. 2206FG220BGG00194259 - PORT EDWARD TO WOZA / NZIMAKWE ROUTE. FROM PORT EDWARD TAXI RANK TURN RIGHT INTO MAIN ROAD ROBOT, PROCEED R61 TOLL TOWARDS MARGATE , PROCEED R61 PA TURN LEFT TOWARDS IZINGOLWENI, NZIMAKWE ROADTARR ROAD, PROCEED R61 TOLL TOWARDS MARGATE , PROCEED R61 PA TURN LEFT TOWARDS IZINGOLWENI, NZIMAKWE ROADTARR ROAD, PROCEED R61 TOLL TOWARDS MARGATE , PROCEED R61 PA TURN LEFT TOWARDS IZINGOLWENI, NZIMAKWE ROADTARR ROAD, PROCEED R61 TOMUNSTER ROAD ?MUNSTER SHOPPING CENTRE INTO IZINGOLWENI GRAVEL ROAD PASS JERICHO STORE PICK UP AND DROP OFF AT GATE STORE, THONGASI ROAD D1097, TURN RIC WOZA ROAD, PROCEED STRAIGHT ALONG WOZA ROADD, TURN LEFT TO PORT EDWARD TAXI RANK. 12.7 2206FG220BGG00194260 - PORT EDWARD - XOLO/ GCILIMA ROUTE FROM PORT EDWARD / XOLO/ GCILIMA ROUTEPORT EDWARD TAXI RANK TOWARDS XOLO ROUTE TRIBAL AREA, PORT EDWARD / XOLO/ GCILIMA AND MARGATE TAXI RANK, PROCEED WITH GRAVEL ROAD PENDUKA MANZAMHL ROAD, PROCEED PASS JABULANI STORE D1095 GRAVEL XOLO SERVICE GRAVEL ROAD, PROCEED ADD TOWARDS GCILIMA, KWA M DROP OFF AND PICK UP , TURN LEFT TO D 1092 XKOTHANENI, TURN AROUND SAME	
 FROM PORT EDWARD TAXI RANK TURN RIGHT INTO MAIN ROAD ROBOTS PROCEED R61 TOLL TOWARDS MARGATE, PROCEED R61 PA BEACH, TURN LEFT TOWARDS IZINGOLWENI, NZIMAKWE ROAD - TAR ROAD PROCEED TO THE OLD MUNSTER ROAD – MUNSTER SHOP TURN RIGHT INTO IZINGOLWENI GRAVEL ROAD PASS JERICO STORE, PICK UP AND DROP OFF AT GATE STORE, TONGASI ROAD D1097 D0861 - WOZA ROAD PROCEED STRAIGHT ALONG WOZA ROAD, TURN LEFT TO PORT EDWARD TAXI RANK. 12.6 2206FG220BGG00194259 - PORT EDWARD TO WOZA / NZIMAKWE ROUTE. FROM PORT EDWARD TAXI RANK TURN RIGHT INTO MAIN ROAD ROBOT, PROCEED R61 TOLL TOWARDS MARGATE , PROCEED R61 PA TURN LEFT TOWARDS IZINGOLWENI. NZIMAKWE ROAD TARR ROAD, PROCEED TO MUNSTER ROAD ?MUNSTER SHOPPING CENTRE INTO IZINGOLWENI GRAVEL ROAD PASS JERICHO STORE PICK UP AND DROP OFF AT GATE STORE, THONGASI ROAD D1097, TURN RIC WOZA ROAD, PROCEED STRAIGHT ALONG WOZA ROADD, TURN LEFT TO PORT EDWARD TAXI RANK. 12.7 2206FG220BGG00194260 - PORT EDWARD - XOLO/ GCILIMA ROUTE FROM PORT EDWARD / XOLO/ GCILIMA ROUTEPORT EDWARD TAXI RANK TOWARDS XOLO ROUTE TRIBAL AREA, PORT EDWARD / INN WOZA ROAD, PROCEED STRAIGHT ALONG WOZA ROADD, TURN LEFT TO PORT EDWARD TAXI RANK. 12.7 2206FG220BGG00194260 - PORT EDWARD - XOLO/ GCILIMA ROUTE FROM PORT EDWARD / XOLO/ GCILIMA ROUTEPORT EDWARD TAXI RANK, PROCEED WITH GRAVEL ROAD PENDUKA MANZAMHL ROAD, PROCEED PASS JABULANI STORE D1095 GRAVEL XOLO SERVICE GRAVEL ROAD, PROCEED ALONG TOWARDS GCILIMA, KWA M DROP OFF AND PICK UP, TURN LEFT TO TO 1092 NKOTHANENI, TURN AROUND AT NKOTHANENI/THUTHUKA TAXI RANK, TURN RIGHT OK GRAVEL ROAD, THOKOTHE ROAD SERVICE DELIHLAZO TAXI RANK, TURN AROUND SAME BACK. 12.8 220BGG2206EZ0194262 - PORT EDWARD TO MARGATE. FROM PORT EDWARD TAXI RANK TURN RIGHT TO THE ROBOT TURN LEFT TO R61 AND PROCEED WITH R61 TOWARDD PICK UP AND DROP OFF AT MUNSTER, PROCEED TO TRAFALGAR PICK UP AND DROP OFF. AND PROCEED WITH R61 TOWARDD PICK UP AND DROP OFF AT MUNSTER, PROCEED TO TRAFALGAR PICK UP	LONG GRAVEL 1 TO WOZA
 FROM PORT EDWARD TAXI RANK TURN RIGHT INTO MAIN ROAD ROBOT, PROCEED R61 TOLL TOWARDS MARGATE, PROCEED R61 PA TURN LEFT TOWARDS IZINGOLWENI. NZIMAKWE ROAD TARR ROAD, PROCEED TO MUNSTER ROAD ?MUNSTER SHOPPING CENTRE INTO IZINGOLWENI GRAVEL ROAD PASS JERICHO STORE PICK UP AND DROP OFF AT GATE STORE, THONGASI ROAD D1097, TURN RIG WOZA ROAD, PROCEED STRAIGHT ALONG WOZA ROADD, TURN LEFT TO PORT EDWARD TAXI RANK. 12.7 2206FG220BGG00194260 - PORT EDWARD - XOLO/ GCILIMA ROUTE FROM PORT EDWARD / XOLO/ GCILIMA ROUTEPORT EDWARD TAXI RANK TOWARDS XOLO ROUTE TRIBAL AREA, PORT EDWARD/ IZING ROAD, TURN RIGHT PENDUKA TOWARDS GCILIMA ROUTEPORT EDWARD TAXI RANK, PROCEED WITH GRAVEL ROAD PENDUKA MANZAMHL ROAD, PROCEED PASS JABULANI STORE D1095 GRAVEL XOLO SERVICE GRAVEL ROAD, PROCEED ALONG TOWARDS GCILIMA, KWA M DR OP OFF AND PICK UP, TURN LEFT TO D1095 GRAVEL XOLO SERVICE GRAVEL ROAD, PROCEED ALONG TOWARDS GCILIMA, KWA M DR OP OFF AND PICK UP, TURN LEFT TO D1092 NKOTHANENI, TURN AROUND AT NKOTHANEN/HUTHUKA TAXI RANK, TURN RIGHT OK GRAVEL ROAD, THOKOTHE ROAD SERVICE DELIHLAZO TAXI RANK, TURN AROUND SAME BACK. 12.8 220BGG2206EZ00194262 - PORT EDWARD TO MARGATE. FROM PORT EDWARD TAXI RANK TURN RIGHT TO THE ROBOT, AT THE ROBOT TURN LEFT TO R61 AND PROCEED WITH R61 TOWARDS PICK UP AND DROP OFF AT MUNSTER, PROCEED TO TRAFALGAR PICK UP AND DROP OFF, AND PROCEED TOWARDS SAN LAMEER PIC DROP OFF ANRINA BEACH PROCEED TOWARDS SOUTHBROOM BUS STOP PICK UP AND DROP OFF, PROCEED TOWARDS SOUTHBROOM BUS SOP PICK UP AND DROP OFF, ROCEED TOWARDS SOUTHBROOM BUS SOP PICK UP AND DROP OFF, ROCEED TOWARDS SOUTHBROOM BUS STOP PICK UP AND DROP OFF, ROCEED TOWARDS SOUTHARDS SOUTHBROOM BUS TOP PICK UP AND DROP OFF, ROCEED TOWARDS SOUTHBROOM BUS STOP PICK UP AND DROP OFF, RAICH PROCEED TOWARDS SOUTHBROOM BUS STOP PICK UP AND DROP OFF, PROCEED TOWARDS SOUTHBROOM SOUTH R620 TO EMOYENI TAXI RANK, SAME ROUTE BACK TO THE R ALFORD ROAD AND TURN RIGHT WITH ALFORD TO R620, PROCEED WITH R620 TO EMOYENI TAXI RANK, SAME ROU	HOPPING CENTRE,
TURN LEFT TOWARDS IZINGOLWENI. NZIMAKWE ROAD TARR ROAD, PROCEED TO MUNSTER ROAD ?MUNSTER SHOPPING CENTRE INTO IZINGOLWENI GRAVEL ROAD PASS JERICHO STORE PICK UP AND DROP OFF AT GATE STORE, THONGASI ROAD D1097, TURN RIC WOZA ROAD, PROCEED STRAIGHT ALONG WOZA ROADD, TURN LEFT TO PORT EDWARD TAXI RANK. 12.7 2206FG220BGG0194260 - PORT EDWARD - XOLO/ GCILIMA ROUTE FROM PORT EDWARD / XOLO/ GCILIMA ROUTEPORT EDWARD TAXI RANK TOWARDS XOLO ROUTE TRIBAL AREA, PORT EDWARD/ IZING ROAD, TURN RIGHT PENDUKA TOWARDS GCILIMA AND MARGATE TAXI RANK, PROCEED WITH GRAVEL ROAD PENDUKA MANZAMHL ROAD, PROCEED PASS JABULANI STORE D1095 GRAVEL XOLO SERVICE GRAVEL ROAD, PROCEED ALONG TOWARDS GCILIMA, KWA M DROP OFF AND PICK UP, TURN LEFT TO D1092 NKOTHANENI, TURN AROUND AT NKOTHANENI/THUTHUKA TAXI RANK, TURN RIGHT OK GRAVEL ROAD, THOKOTHE ROAD SERVICE DELIHLAZO TAXI RANK, TURN AROUND SAME BACK. 12.8 2208GG2206EZ00194262 - PORT EDWARD TO MARGATE. FROM PORT EDWARD TAXI RANK TURN RIGHT TO THE ROBOT, AT THE ROBOT TURN LEFT TO R61 AND PROCEED WITH R61 TOWARDS PICK UP AND DROP OFF AT MUNSTER, PROCEED TO TRAFALGAR PICK UP AND DROP OFF AND PROCEED TOWARDS SOUTHBROOM BUS STOP PICK UP AND DROP OFF AT MUNSTER, PROCEED TOWARDS SOUTBROP NEW PARINA BEACH PROCEED TOWARDS SOUTBROOM BUS STOP PICK UP AND DROP OFF, RANCEL PROCEED TOWARDS SOUTBREOM BUS STOP PICK UP AND DROP OFF, RANCEL PROCEED TOWARDS SOUTBREOM BUS STOP PICK UP AND DROP OFF, RANCEL PROCEED TOWARDS SOUTBREOM BUS STOP PICK UP AND DROP OFF, RANCEL PROCEED TOWARDS SOUTBREOM BUS STOP PICK UP AND DROP OFF, RANCEL PROCEED TOWARDS SOUTBREOM BUS STOP PICK UP AND DROP OFF, RANCEL PROCEED TOWARDS SOUTBREOM BUS STOP PICK UP AND DROP OFF, RANCEL PROCEED TOWARDS SOUTBREOM BUS STOP PICK UP AND DROP OFF, AND ROACH PROCEED TOWARDS SOUTBREOM	
 FROM PORT EDWARD / XOLO/ GCILIMA ROUTEPORT EDWARD TAXI RANK TOWARDS XOLO ROUTE TRIBAL AREA, PORT EDWARD/ IZING ROAD, TURN RIGHT PENDUKA TOWARDS GCILIMA AND MARGATE TAXI RANK, PROCEED WITH GRAVEL ROAD PENDUKA MANZAMHL ROAD, PROCEED PASS JABULANI STORE D1095 GRAVEL XOLO SERVICE GRAVEL ROAD, PROCEED ALONG TOWARDS GCILIMA, KWA M DROP OFF AND PICK UP, TURN LEFT TO D1092 NKOTHANENI, TURN AROUND AT NKOTHANENI/THUTHUKA TAXI RANK, TURN RIGHT OK GRAVEL ROAD, THOKOTHE ROAD SERVICE DELIHLAZO TAXI RANK, TURN AROUND AT NKOTHANENI/THUTHUKA TAXI RANK, TURN RIGHT OK GRAVEL ROAD, THOKOTHE ROAD SERVICE DELIHLAZO TAXI RANK, TURN AROUND SAME BACK. 12.8 220BGG2206EZ00194262 - PORT EDWARD TO MARGATE. FROM PORT EDWARD TAXI RANK TURN RIGHT TO THE ROBOT, AT THE ROBOT TURN LEFT TO R61 AND PROCEED WITH R61 TOWARDD PICK UP AND DROP OFF AND PROCEED TOWARDS SAN LAMEER PIC DROP OFF MARINA BEACH PROCEED TO TRAFALGAR PICK UP AND DROP OFF, PROCEED STRAIGHT WITH R61, TALFORD ROAD AND TURN RIGHT WITH ALFORD TO R620, PROCEED WITH R620 TO EMOYENI TAXI RANK, SAME ROUTE BACK TO THE ROBOT TO READ TO MANGATE. 	TRE, TURN RIGHT
 ROAD, TURN RIGHT PENDUKA TOWARDS GCILIMA AND MARGATE TAXI RANK, PROCEED WITH GRAVEL ROAD PENDUKA MANZAMHL ROAD, PROCEED PASS JABULANI STORE D1095 GRAVEL XOLO SERVICE GRAVEL ROAD, PROCEED ALONG TOWARDS GCILIMA, KWA M DROP OFF AND PICK UP, TURN LEFT TO D1092 NKOTHANENI, TURN AROUND AT NKOTHANENI/THUTHUKA TAXI RANK, TURN RIGHT OK GRAVEL ROAD, THOKOTHE ROAD SERVICE DELIHLAZO TAXI RANK, TURN AROUND SAME BACK. 220BGG2206E200194262 - PORT EDWARD TO MARGATE. FROM PORT EDWARD TAXI RANK TURN RIGHT TO THE ROBOT, AT THE ROBOT TURN LEFT TO R61 AND PROCEED WITH R61 TOWARDS PICK UP AND DROP OFF AT MUNSTER, PROCEED TO TRAFALGAR PICK UP AND DROP OFF AND PROCEED TOWARDS SAN LAMEER PIC DROP OFF MARINA BEACH PROCEED TOWARDS SOUTHBROOM BUS STOP PICK UP AND DROP OFF, PROCEED TOWARDS SAN LAMEER PIC DROP OFOR MONT AND TURN RIGHT WITH ALFORD TO R620, PROCEED WITH R620 TO EMOYENI TAXI RANK, SAME ROUTE BACK TO THE R 	
FROM PORT EDWARD TAXI RANK TURN RIGHT TO THE ROBOT, AT THE ROBOT TURN LEFT TO R61 AND PROCEED WITH R61 TOWARDS PICK UP AND DROP OFF AT MUNSTER, PROCEED TO TRAFALGAR PICK UP AND DROP OFF AND PROCEED TOWARDS SAN LAMEER PIC DROP OFF MARINA BEACH PROCEED TOWARDS SOUTHBROOM BUS STOP PICK UP AND DROP OFF, PROCEED STRAIGHT WITH R61, T ALFORD ROAD AND TURN RIGHT WITH ALFORD TO R620, PROCEED WITH R620 TO EMOYENI TAXI RANK, SAME ROUTE BACK TO THE R	MHLOPHE GRAVEL /A MKHIZE STORE ?
PICK UP AND DROP OFF AT MUNSTER, PROCEED TO TRAFALGAR PICK UP AND DROP OFF AND PROCEED TOWARDS SAN LAMEER PIC DROP OFF MARINA BEACH PROCEED TOWARDS SOUTHBROOM BUS STOP PICK UP AND DROP OFF, PROCEED STRAIGHT WITH R61, T ALFORD ROAD AND TURN RIGHT WITH ALFORD TO R620, PROCEED WITH R620 TO EMOYENI TAXI RANK, SAME ROUTE BACK TO THE R	
	PICK UP AND 61, TURN LEFT TO
12.9 220BGG2206FG00194258 - PORT EDWARD / BRAEMAR/IZINGOLWENI/ MARGATE ROUTE	
STARTING POINT – BREAMER ROAD, IZINGOLWENI, PORT EDWARD TURN LEFT INTO BREAMER ROAD. PROCEED ALONG BREAMER RO IZINGOLWENI, TURN RIGHT- GRAVEL ROAD BREAMER /NZIMAKWE ROAD, ENKONENI STORE- DROP OFF AND PICK UP, PROCEED ALONG ROAD – ENKONENI TOWARDS NZIMAKWE, PROCEED ALONG, PASS ENTABENI SCHOOL, PROCEED SOMPISI STORE, TURN LEFT D861 PROCEED TO BHAMBULA TAXI RANK, THONGASI ROAD TOWARDS PORT EDWARD, PROCEED PASS THONGASI SCHOOL, THONGASI TA BALULA ROAD, TURN RIGHT TOWARDS PORT EDWARD TAXI RANK, SAME ROUTINE BACK.	LONG GRAVEL 861 TO WOZA,



GAZETTE LGKZNG46-2023-FEB

REGION: ALL

12.10 KZPRERC2807320 - PORT EDWARD TO WOZA (ALTERNATIVE ROUTE) FROM WOZA NKONENI SPORTS FIELD PROCEED TO WOZA PICK AND DROP OFF KWANDELU, PROCEED TO MSINSINI PICK AND DROP OFF, PROCEED ALONG D0861 TURN LEFT P69 DROP OFF KWAMHAMBULA, TURN RIGHT D1097, PROCEED ALONG PICK AND DROP AT THONGATHI BUS STOP, TURN RIGHT INTO R61, PROCEED TO LEISURE BAY PICK AND DROP, THEN PROCEED TO PORT EDWARD AT THE ROBOT TURN RIGHT TO IZINGOLWENI AND TURN LEFT TO PORT EDWARD TAXI RANK AND RETURN BACK USING THE SAME ROUTE.

	transport Department: Transport Province of KwaZulu-Natal		GAZETTE LGKZNG46-2023-FEB REGION: ALL
1) 3)	Application Number: APP0150822 Applicant: SWI SIBISI ID NO. 7810075349089 Association: ZAMOKUHLE TAXI ASSSOCIATION (PORT SHEPS)	2) 4)	Gazette Number: LGKZNG46-2023-FEB Applicant Address: P.O BOX 210 HIBBERDENE KWA ZULU NATAL
5)	Existing Licence Holder: NOT APPLICABLE ID NO. NOT APPLICABLE	6)	4220 Existing Licence Holder Address: NOT APPLICABLE
7) 9) 11)	Type of application: NEW OPERATING LICENCE Vehicle Type: MINIBUS Region: UGU-OGWINI	8) 10)	Operating Licence Number: NOTAVAILABLE 1 X 15 (SEATED) + 0 (STANDING)
12.1	KZPRERC2808006 - PORT SHEPSTONE TO DURBAN FORWARD ROUTE: FROM APPROVED TAXI RANK PORT SHEPSTONE PROCEED ALONG RYI INTO REYNOLDS STREET PROCCED AND TURN LEFT INTO CONNER STI PROCEED ALONG R102 AFTER MHLUNGWA BRIDGE TURN RIGHT TO JO AMANZIMTOTI AND TURN LEFT INTO M4, PROCEED ALONG N2 AND TUR AT ISIPINGO, REUNION, MEGA CITY, WEMA AND PROCEED ALONG ANF ALONG M4 AND CROSS SMITH (ANTON LEMBEDE STREET), CROSS WES RANK 614 ON BROOK STREET OFF-LOAD PASSENGERS. RETURN ROUTE: FROM APPROVED TAXI RANK 61A BROOK STREET PROCEED AND JOIN STREET AND TURN RIGHT INTO SMITH STREET (ANTON LEMBEDE) PRO ALONG N2 PASS UMTHWALUME, PROCEED TURN LEFT INTO R102, PRO STREET LEFT INTO CONNOR STREET AND TURN RIGHT INTO REYNOLD STREET LEFT INTO CONNOR STREET AND TURN RIGHT INTO REYNOLD STREET LEFT INTO RONNOR STREET AND TURN RIGHT INTO REYNOLD	REET, PROC DIN N2, PROC RN LEFT INTC TURN RIGH ST STREET (WEST STREET (WEST STREE DCEED TURN DCEED PASS STREET TU	EED AND TURN RIGHT INTO AIKEN STREET JOIN R102 NORTH, EED ALONG AND PASS SCOTTBURGH, PASS UMKOMAAS, PASS MA OR TURN LEFT INTO JOINER ROAD, PROCEED AND OFF-LOAD I INTO HIMALAYA ROAD AND TURN LEFT JOIN M4 PROCEED DR PIXLEY KASEME) AND JOIN BROOK STREET, PROCEED TO ET (DR PIXLEY KASEME) AND PROCEED TURN RIGHT INTO BROAD I LEFT TO M4 SOUTH PROCEED AND JOIN N2 SOUTH, PROCEED HIBBERDENE PROCEED ALONG R102 TURN RIGHT INTO AIKEN RN LEFT INTO DENIS SHEPSTONE TURN RIGHT INTO RYDER
12.2	KZPRERC2808055 - PORT SHEPSTONE TO UMTATA FORWARD ROUTE: FROM PORT SHEPSTONE TAXI RANK TURN RIGHT INTO MANDELA DRIV IZINGOLWENI, HARDING, LEFT INTO N2 PASS KOKSTAD, PASS MT AYLIF RIGHT INTO UMTATA TAXI RANK. RETURN: FROM APPROVED TAXI RANK IN UMTATA TURN LEFT INTO MADEIRA ST TSOLO, QUMBU, MT AYLIFF, KOKSTAD, HARDING, IZINGOLWENI, MURCI AND TURN LEFT INTO RYDER STREET INTO APPROVED TAXI RANK IN P	F, QUMBU, REET TURN HISTON, BOB	ISOLO, MT FRERE PROCEED TO UMTATA INTO MADEIRA STREET RIGHT INTO N2 PROCEED ALONG N2 PASS MOUNT FRERE, BOYI AND PROCEED, TURN LETT INTO MANDELA DRIVE, PROCEED
12.3	KZPRERC2808104 - PORT SHEPSTONE TO JOHANNESBURG FORWARD ROUTE: FROM APPROVED TAXI RANK IN PORT SHEPSTONE PROCEED ALONG F INTO REYNOLDS STREET, TURN LEFT INTO CONNOR STREET TURN RIC INTO N2 PROCEED AND TURN LEFT INTO R603, PROCEED AND TURN RI VOSLOORUS, PROCEED INTO HARROW ROAD, ANDERSON STREET TO RETURN: FROM APPROVED TAXI RANK IN WANDERERS STREET TAXI RANK IN JC N3 AND TURN RIGHT INTO R603 TO UMBUMBULU TURN RIGHT INTO N2, TURN RIGHT INTO AKEN STREET TOR LEFT INTO CONNOR STREET R INTO RYDER STREET PROCEED TO APPROVED TAXI RANK IN PORT SHI	GHT INTO AII IGHT INTO N WANDERER HANNESBU PROCCED / IGHT INTO F	KEN STREET, TURN LEFT INTO R102 PROCEED AND TURN RIGHT 3, PROCEED PASS MONTROSE GARAGE, PROCEED PASS S STREET INTO TAXI RANK IN JOHANNESBURG. RG PROCEED TO N3, PROCEED TO PIETERMARITZBURG ALONG ALONG AND TURN LEFT INTO R102 PASS HIBBERDENE, PROCEED EVNOLDS STREET LEFT INTO DENIS SHEPSTONE STREET RIGHT
12.4	KZPRERC2808153 - PORT SHEPSTONE TO UMZINTO FORWARD ROUTE: FROM APPROVED TAXI RANK IN PORT SHEPSTONE PROCEED ALONG F TURN RIGHT INTO WOOLY STREET AND TURN LEFT INTO CONNOR STR PROCEED AND TURN RIGHT INTO N2 NORTH PROCEED AND TURN LEF TURN RIGHT INTO APPROVED TAXI RANK AT UMZINTO. RETURN: FROM APPROVED TAXI RANK INTO UMZINTO TURN LEFT INTO UMZINTO SOUTH PROCEED AND PASS EFAFA, MTHWALUME, HIBBERDENE, PROC CONNOR STREET AND TURN RIGHT INTO WOOLY STREET AND LEFT IN INTO APPROVED TAXI RANK IN PORT SHEPSTONE AND OFF-LOAD.	RYDER STRE REET AND TU T ISEZELA R D MAIN ROAI CEED ALONG	ET TURN LEFT INTO DENIS SHEPSTONE STREET, PROCEED AND IRN RIGHT INTO AIKEN STREET, PROCEED TURN LEFT INTO R102, OAD, PROCEED ALONG, PASS EMALANGENI, PROCEED STRAIGHT D, PROCEED ALONG INTO SEZELA ROAD, TURN RIGHT INTO N2 S R102 TURN RIGHT INTO AIKEN STREET AND TURN LEFT INTO
12.5	KZPRERC2808202 - PORT SHEPSTONE TO LUSIKISIKI (NEW) FORWARD: FROM APPROVED TAXI RANK PORT SHEPSTONE ALONG RYDER STREET QUALITY STREET, PROCEED TURN RIGHT INTO OSCAR NERO STREET / AT BHUKUZINI PROCEED AND APSS AT NHLEZI, FLAGSTAFF, PLANGWE HOSPITAL PROCEED, TURN LEFT INTO APPROVED TAXI RANK LUSIKISII RETURN: FROM APPROVED TAXI RANK LUSIKISIKI TURN LEFT INTO R61 NO PICK PROCEED AND PASS AT REBOUDT, LUKHOLO, PELEPELE, SEAVIEW, PO LEFT INTO R620, PASS MARGATE, PASS SHELLY BEACH TURN LEFT INT AND TURN LEFT INTO RYDER STREET INTO APPROVED TAXI RANK POF CONDITION: THERE IS NO PICK UP IN MARGATE ON ROUTE FROM LUSII	AND TURN L INI, NKONZO KI. UP ON THE DRT EDWAR TO R103 IZO TO QUALITY RT SHEPSTC	EFT N2, PROCEED ALONG R61 NO PICK UP ON THE ROAD, PASS , MAGWAMBU, PHAMATHOU, THANDATHO, SAINT ELIZABETH ROAD, PROCEED ALONG R61 NO PICK UP AT FLAGSTAFF, BIZANA, D, TONGASI, SOUTH BROOM TURN RIGHT INTO ALFODAVE TURN SHA ROAD TURN RIGHT INTO R61 PROCEED AND TURN LEFT INTO STREET, TURN RIGHT INTO R61 PROCEED AND TURN LEFT INTO STREET, TURN RIGHT INTO NELSON MANDELA DRIVE, PROCEED
12.6	KZPRERC2808251 - PORT SHEPSTONE TO BIZANA (NEW) FORWARD: FROM APPROVED TAXI RANK PORT SHEPSTONE INTO RYDER STREET QUALITY STREET AND RIGHT INTO NELSON MANDELA DRIVE, PROCEED TURN LEFT INTO N2, PROCEED AND TURN RIGHT INTO R61 NO PICK UP REDOUBT, PELEPELE, PROCEED ALONG R61 AND LEFT INTO APPROVE RETURN: FROM APPROVED TAXI RANK BIZANA INTO R61 PROCEED ALONG R61 N RANK LEFT INTO N2 PROCEED TURN RIGHT INTO OSCAR NERO STREET NELSON MANDELA DRIVE AND TURN LEFT INTO RYDER STREET AND IN	D TURN LEF OF PASSEN D TAXI RAN NO PICKING T AND TURN	I INTO QUALITY STREET AND RIGHT INTO OSCAR NERO STREET, IGERS ON THE ROUTE, PROCEED ALONG R61 PASS SEA VIEW, (IN BIZANA AND OFF-LOAD. UP PASSENGERS BEFORE REACHING PORT SHEPSTONE TAXI LEFT INTO QUALITY STREET, PROCEED TURN RIGHT INTO

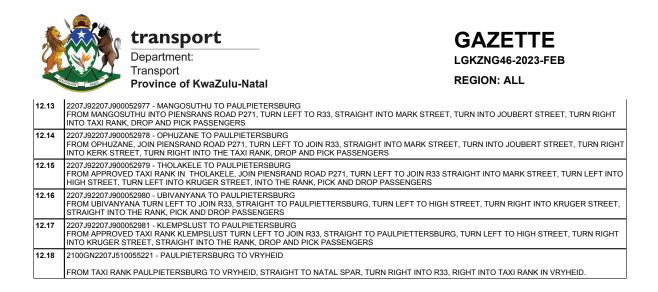
 Image: stream of the stream

		transport Department: Transport Province of KwaZulu-Natal		GAZETTE LGKZNG46-2023-FEB REGION: ALL
1)	Application Nun	1ber: APP0150844	2)	Gazette Number: LGKZNG46-2023-FEB
3)	Applicant: SM L ID NO. 75060955 Association: WA		4)	Applicant Address: PO. BOX 26 LADYSMITH 3370
5)	Existing Licence ID NO. NOT APF	• Holder: NOT APPLICABLE ·LICABLE	6)	Existing Licence Holder Address: NOT APPLICABLE
7)	Type of applicat	ion: NEW OPERATING LICENCE	8)	Operating Licence Number: NOTAVAILABLE
9)	Vehicle Type: M		10)	1 X 15 (SEATED) + 0 (STANDING)
11)	Region: UTHUK	ELA		
12.1	EZIHLABATHINI, VAALKOP, SPAN N11, STRAIGHT ILLING ROAD TA ALTERNATIVE: F SGWEJE SECON EKUVUKENI, TO	TURN LEFT TO HELPMEKAAR ROAD, SGWÉJE SI DIKRONI, BACK TO HELPMEKAAR ROAD TO EKU' TO CRAWSHAW STREET, TO LYLLE STREET TURI XI RANK AND RETURN. ROM UITVAL TAXI RANK, ESAMBANENI P361, DOI IDARY SCHOOL BACK TO HELPMEKAAR ROAD, TI WAAIHOEK NOQHAZA, FITTY PARK, BACK TO HE	ECONDARY SCHOO /UKENI TO WAAIHO N LEFT TO PLAZA T/ JGLAS MAWENI HIG JRN LEFT TO SOMS LPMEKAAR ROAD, S	, THOLENI, SLANFORD DOUGLAS, MAHWENI HIGH SCHOOL, L, BACK TO HELPMEKAAR ROAD TURN LEFT TO SOMSHOEK EK NOQHAZA, FITTY PARK, BACK TO HELMEKAAR ROAD, JOIN AXI RANK (DROP OFF AND PICK UP), BACK LYLLE STREET TO SH SCHOOL, EZIHLABATHINI, TURN LEFT TO HELPMEKAAR ROAD, SHOEK, SPANDITHON, BACK TO HELPMEKAAR ROAD, TO STEDVILLE (DROP OFF AND PICK UP), STRAIGHT TO CRAWSHAW BACK TO LYLLE STREET TO ILLINGS ROAD TAXI RANK AND
12.2	FROM EKUVUKE			STRAIGHT TO CRAWSHAW STREET TOLYLLE STREET, TURN LEFT T TO ILLING STREET TAXI RANK AND RETURN ALONG THE SAME
12.3	FROM WAAIHOE PASSENGERS B ALTERNATIVE: FROM WAAIHOE C.F.C.C., BACK T TO MURCHISON	ACK TO LYLLE STREET TO ILLING ROAD TAXI RAI K NOQHAZA TO HELPMEKAAR TO SHEPSTONE R O HYDE STREET AND FAIRDOUGH STREET, LEFT	NK AND RETURN AL OAD, TURN LEFT TO TO EGERTON STR ID CROSS MURCHIS	O FAIRDOUGH STREET, TURN RIGHT TO HYDE STREET INTO KEET, RIGHT DIAMANA STREET, CONVENT STREET TURN RIGHT SON TO PORT ROAD, LEFT TO BATTERY STREET, TO HOSPITAL

		transport Department: Transport Province of KwaZulu-Natal		GAZETTE LGKZNG46-2023-FEB REGION: ALL
1)	Application Nun	nber: APP0150846	2)	Gazette Number: LGKZNG46-2023-FEB
3)	Applicant: EB K ID NO. 73022456 Association: BE		4)	Applicant Address: P.O BOX 397 BERGVILLE 3350
5)	Existing Licence ID NO. NOT APF	e Holder: NOT APPLICABLE LICABLE	6)	Existing Licence Holder Address: NOT APPLICABLE
7)	Type of applicat	ion: NEW OPERATING LICENCE	8)	Operating Licence Number: NOTAVAILABLE
9)	Vehicle Type: M	INIBUS	10)	1 X 15 (SEATED) + 0 (STANDING)
11)	Region: UTHUK	ELA		
12.1	FROM ZWELISH JOIN P288, TURI			SERVE B AND RETURN, JOIN D1378, TURN RIGHT TO D1379 AND AM, TURN LEFT TO WEST STREET, LEFT TO BERGVILLE TAXI RANK,

		transport Department: Transport Province of KwaZulu-Natal		GAZETTE LGKZNG46-2023-FEB REGION: ALL
1)	Application Nun	nber: APP0150864	2)	Gazette Number: LGKZNG46-2023-FEB
3)	Applicant: NNB ID NO. 58040704 Association: INT		4)	Applicant Address: P.O BOX 1389 DUNDEE 3000
5)	Existing Licence ID NO. 46071952	e Holder: GE MTHANTI 256084	6)	Existing Licence Holder Address: PO BOX 1389 DUNDEE KWA ZULU NATAL 3080
7)	Type of applicat	ion: DECEASED TRANSFER AND NEW OPERATING	8)	Operating Licence Number: LGKZN0103000056
9)	Vehicle Type: M	INIBUS	10)	1 X 15 (SEATED) + 0 (STANDING)
11)	Region: AMAJU	BA		
12.1		0054548 - DANNHAUSER TO DUNDEE JSER TAXI RANK PASS STEELDRIFT ROAD PASS HATTINGSI	PRUIT E	NTER DUNDEE ON KARELS ROAD TO DUNDEE TAXI RANK AND
12.2			EFT PAS	S HILLTOP FARM TURN LEFT PASS ANNIEVILLE T-JUNCTION
12.3	FROM DANNHAU	0054551 - DANNHAUSER TO NEWCASTLE JSER TAXI PROCEED ENTER N11, TURN RIGHT PASS BALLE I RANK AND RETURN.	NGEICH	PASS KILBARCHEN TURN LEFT, PROCEED ENTER ON ALLEN
12.4	FROM DANNHAU	0054553 - DANNHAUSER TO LADYSMITH JSER TAXI RANK PROCEED ON MARIE STREET TO N11 TURI RN LEFT TO TAXI RANK AND RETURN.	N LEFT I	PASS SUNSET HOTEL PASS BLATBACK ENTER LADYSMITH ON
12.5	FROM DANNHAU TO PIETERS EN	TER N11, TURN LEFT PASS COLENSO PASS ESTCOURT ON	ULTRA	ASS BLATBACK LUFORE ENTER LADYSMITH TURN LEFT PROCEED CITY PASS MOOIRIVER PASS TOLLGATE PASS ALBERT STREET TO WORBAN STATION TAXI RANK AND RETURN.
12.6		0054556 - NYANYADU TO DUNDEE DU TAXI RANK TO DUNDEE PASS SHONGWE NEW MINE ENT	ERS DU	NDEE WILSONS STREET TO TAXI RANK.
12.7		0054580 - DANNHAUSER TO VRYHEID JSER PASSES DUNDEE, PASS TAY SIDE, STRAIGHT TO VRYI	HEID TA	XI RANK AND RETURN.
12.8	FROM KILKILLIE	0054582 - KILKILLIE TO DANNHAUSER PASS ANNIVILLE, PASS HILLTOP, TURN RIGHT TO ENTER M) RETURN ALONG THE SAME ROUTE.	AIN RAG	DD TO DANNHAUSER, TURN LEFT TO DANNHAUSER STRAIGHT TO

×.				
2		transport		GAZETTE
2		Department: Transport		LGKZNG46-2023-FEB
	Statute - State	Province of KwaZulu-Natal		REGION: ALL
1)	Application Num	nber: APP0150868	2)	Gazette Number: LGKZNG46-2023-FEB
3)	Applicant: EB N ID NO. 61100603		4)	Applicant Address: P.O BOX 11
	Association: ZA	MOKUHLE TAXI ASSOCIATION (PAULPIETERS)		PAULPIETERSBURG KWAZULU-NATAL 3180
5)	Existing Licence ID NO. NOT APP	9 Holder: NOT APPLICABLE PLICABLE	6)	Existing Licence Holder Address: NOT APPLICABLE
7)	Type of applicat	ion: NEW OPERATING LICENCE	8)	Operating Licence Number: LGKZN0303000610
9)	Vehicle Type: M		10)	1 X 15 (SEATED) + 0 (STANDING)
11) 12.1	Region: UTHUK			
	FROM APPROVE TO MIDDLE STR	EET, TURN LEFT STRAIGHT TO KRUGER STREET, STRA		SBURG FROM LUNERBURG TO JOIN MARK STREET, TURN RIGHT HE RANK, DROP AND PICK PASSENGERS.
12.2	FROM APPROVE RIGHT TO MIDD	LE STREET, TURN LEFT STRAIGHT TO KRUGER STREET	NK IN PAULI	PIETTERSBURG FROM LUTHILUNYE TO JOIN MARK STREET, TURN INTO THE RANK,
12.3	FROM PAULPIET STREET, JOIN R PASSENGERS, S	33, STRAIGHT ON WITH R33, TURN RIGHT TO R34, PASS	S OSIZWENI,	BERT STREET, TURN RIGHT TO KERK STREET, TURN LEFT TO HIGH AND DROP PASSENGERS, PASS MADADENI AND DROP IREET AND TURN RIGHT WITH ALLEN STREET, STRAIGHT TO
12.4	FROM PAULPIET LEFT TO HIGH S PASSENGERS, F STRAIGHT INTO PASSENGERS, F AND R102, PAS	TREET TO JOIN R33, PASS STILWATER, STRAIGHT INTC ASS TUGELA FERRY TAXI RANK AND DROP PASSENGE THE RANK AND DROP PASSENGERS PASS COLENSO S PASS PIETERMARITZBURG AND DROP PASSENGERS, P) R33 TO DU ERS, PASS C STREET INTC ASS MARIAN	SHT TO JOUBERT STREET, TURN RIGHT TO KERK STREET, TURN NDEE, TURN RIGHT INTO R33, PASS POMEROY AND DROP OLENSO ROAD INTO R74, TURN LEFT R33 INTO COKEY STREET, R74, TURN LEFT R33, THROUGH TO NEW HANOVER AND DROP HILL TOLL PLAZA, INTO N3, STRAIGHT TO DURBAN PASS N3 OR M4 IGENI ROAD, INTO R102, STRAIGHT INTO FYNN STREET, THROUGH
12.5	2100GN11008Z1	0053002 - PAULPIETTERSBURG TO JOHANNESBURG		
	FROM PAULPIETTERSBURG TAXI RANK TURN RIGHT TO KRUGER STREET, TURN LEFT TO JOUBERT STREET, TURN RIGHT TO MARK STREET, INTO R33, PIET RETIEF TAXI RANK AND DROP PASSENGERS, TURN TO N2 FROM R33, PASS KERK STREET, PIET RETIEF TO ERMELO AND DROP PASSENGERS, N2 FROM ERMELO, TURN RIGHT TO BORDER STREET, TURN LEFT INTO WEDGE WOOD LANE, TURN RIGHT INTO SLUITEN STREET, TURN LEFT INTO JOUBERT STREET, RIGHT INTO ENNIS STREET, PASS ERMELO TAXI RANK AND DROP PASSENGERS, LET INTO OSTHUIZEN STREET, RIGHT INTO BETHAL AT ROAD N17, FROM BETHAL TAXI RANK AND DROP PASSENGERS, GO STRAIGHT INTO SCHEEPERS STREET, RIGHT INTO DANWAL STREET, TURN RIGHT AND TAKE THE N17 TO TRICHARD, FROM TRICHARD AND DROP PASSENGERS, GO STRAIGHT WITH VOORTREKKER STREETAU USING THE N17 GO TO KINGROSS TAXI RANK AND DROP PASSENGERS, FROM KINGROSS TAXI RANK USE THE MAIN ROAD AND GO STRAIGHT TO LEANDRA TAXI RANK AND DROP PASSENGERS, STROM KINGROSS TAXI RANK USE THE MAIN ROAD AND GO STRAIGHT TO LEANDRA TAXI RANK AND DROP PASSENGERS, FROM KINGROSS TAXI RANK USE THE MAIN ROAD AND GO STRAIGHT TO LEANDRA TAXI RANK AND DROP PASSENGERS, USING THE INTO SORDA STREET AND GO STRAIGHT TO SPRINGS TAXI RANK AND DROP PASSENGERS WITH THE R29 AND PASS DEVON, FROM SPRINGS USING THE ERMELO ROAD, GO STRAIGHT TO THE R29, TURN RIGHT WITH R29, INTO PAUL KRUGER STREET AND THEN GO STRAIGHT TO BENONI USING THE ERMELO ROAD, GO STRAIGHT TO DAGERHAM ROAD, TURN LEFT TO BOLTON ROAD, TURN TO LIVERPOOL ROAD, TURN LEFT TO MUIN ROAD TO BENONI TAXI RANK, DROP AND PICK PASSENGERS, FROM BENONI TAXI RANK, TURN RIGHT TO LURENPOOL ROAD, TURN LEFT TO THE M56, LINCOLN ROAD, LEFT INTO COMMISSION STREET TO BOKSBURG TAXI RANK AND DROP PASSEGERS, TURN RIGHT TO DURMINGHAM ROAD, LEFT TO THE M56, LINCOLN ROAD, LEFT INTO COMMISSION STREET TO BOKSBURG TAXI RANK, AND DROP PASSENGERS, TURN RIGHT TO RONDEBULT ROAD M46 TO GERMISTON TURN RIGHT TO RAILWAY STREET TO GERMISTON TAXI RANK, RAND DROP PASSENGERS, TURN RIGHT TO BONDEBULT ROAD M46 TO GERMISTON TURN RIGHT TO RAILWAY STREET. TO BOKSBURG TAXI RANK AND DROP PASSE			
12.6	FROM PIENSRA	TREET RIGHT INTO TAXI RANK, PICK AND DROP PASSE	NGERS.	NTO MARK STREET, TURN LEFT INTO HIGH STREET, TURN LEFT
12.7				
	RIGHT INTO THE	TAXI RANK, DROP AND PICK PASSENGERS.	STRAIGHT IN	TO MARK STREET, TURN LEFT INTO JOUBERT STREET, TURN
12.8		052969 - BHADENI TO PAULPIETERSBURG ND ROAD P271, TURN LEFT INTO HIGH STREET, TURN L	EFT INTO KF	RUGER STREET INTO THE TAXI RANK, PICK AND DROP
		ND ROAD P271, TURN LEFT TO JOIN R33, STRAIGHT TO RIGHT INTO THE TAXI RANK AT KRUGER STREET, DROF		ET, TURN LEFT INTO JOUBERT STREET, TURN RIGHT INTO KERK PASSENGERS.
12.9		052970 - MDWADLAZA TO PAULPIETERSBURG AZA INTO PIENSRAND P271,TURN LEFT TO JOIN R33, ST	FRAIGHT INT	O MARK STREET TURN INTO JOUBERT
12.10	FROM DUMBE L	052973 - DUMBE TO PAULPIETERSBURG OCATION TURN RIGHT TO JOIN R33, STRAIGHT INTO M. INTO THE TAXI RANK, PICK AND DROP PASSENGERS	ARK STREET	, TURN LEFT INTO HIGH STREET, TURN LEFT INTO KRUGER
12.11	FROM APPROVE		FROM THO	TERSBURG LAKELE JOIN PIENSRAND ROAD P271, TURN LEFT TO JOIN R33, R STREET, RIGHT INTO THE TAXI RANK, DROP AND PICK
10.10	STREET, TURN	RIGHT INTO THE TAXI RANK, PICK AND DROP PASSENG		ET, TURN INTO JOUBERT STREET, TURN RIGHT INTO KERK
12.12	FROM APPROVE	052975 - LONGRIDGE TO PAULPIETERSBURG ED TAXI RANK AT LONGRIDGE TURN LEFT TO JOIN R33, JGER STREET, STRAIGHT INTO THE RANK, DROP AND P		O PAULPIETTERSBURG, TURN LEFT TO HIGH STREET, TURN IGERS



		transport Department: Transport Province of KwaZulu-Natal		GAZETTE LGKZNG46-2023-FEB REGION: ALL
1)	Application Nur	nber: APP0150889	2)	Gazette Number: LGKZNG46-2023-FEB
3)	Applicant: MN N ID NO. 57032858 Association: PC		4)	Applicant Address: P.O BOX 2011 POMEROY 3020
5)	Existing Licence ID NO. NOT APP	e Holder: NOT APPLICABLE PLICABLE	6)	Existing Licence Holder Address: NOT APPLICABLE
7)	Type of applicat	ion: NEW OPERATING LICENCE	8)	Operating Licence Number: NOTAVAILABLE
9)	Vehicle Type: M	INIBUS	10)	1 X 15 (SEATED) + 0 (STANDING)
11) 12.1	Region: UMZIN	(ATHI		
	TO WILSON STR LANDMAN STRE HATTINGSPRUIT FROM NEWCASS R103 TO VILLER M2, FROM M2 O ANDERSON STR COMMISSIONEF STREET TURN L RETURN. POME ALTERNATIVE 2 TO WILSON STR LANDMAN STRE	IET, DUNDEE, FROM WILSON ST TURN LEFT ET (R68), FROM KARL LANDMAN STREET FOI FOLLOW R621 TO DANNHAUSER, FROM DAN TLE TURN LEFT ONTO R34 (MEMEL), FOLLOW S, FROM VILLERS TURN RIGHT ONTO N3, FOI FF- RAMP ONTO SIEMERT ROAD (M31), FROM MEET, FROM ANDERSON STREET TO NUGGET S STREET TURN RIGHT INTO RISSIK STREET (EFT INTO WANDERERS, FROM WANDERERS ROY TO JOHANNESBURG. FROM POMEROY TAXI RANK (SHEPSTONE S IET, DUNDEE, FROM WILSON STREET TURN ET (R68), FROM KARL LANDMAN STREET TURN	INTO VICTORIA STREE LOW R68, FROM R68 INHAUSER FOLLOW R1 R34 TO MEMEL, FOLL/ LIOW N3 TO MEIDELBI SIMERT ROAD (M31) STREET, FROM NUGG W9), FROM RISSIK STR TURN LEFT INTO NOOI TREET) TURN RIGHT II LEFT INTO VICTORIA S LOW R68, FROM R68	INTO R33 POMEROY FOLLOW R33 TO HELPMEKAAR, FOLLOW R33 ET (R68), FROM VICTORIA STREET TURN RIGHT INTO KARL TURN RIGHT INTO R621, FOLLOW R621 TO HATTINGSPRUIT, FROM 821 TO N11 TURN RIGHT ONTO N11 FOLLOW N11 TO NEWCASTLE, OW R34 TO VREDE, FOLLOW R34 TO COMELIA (R103), FOLLOW JRG, FOLLOW N3 TO JOHANNESBURG, FROM N3 TURN LEFT ONTO OLLOW INTO END STREET, FROM END STREET OFF RAMP ONTO SET STREET TURN LEFT INTO COMMISSIONER STREET (R24), FROM LEET (M9) TURN RIGHT INTO DEVILLERS STREET, FROM DEVILLERS RD STREET JOHANNESBURG RAILWAY STATION TAXI RANK. NTO R33 POMEROY, FOLLOW R33 TO HELPMEKAAR, FOLLOW R33 STREET (R68), FROM VICTORIA STREET TURN RIGHT INTO KARL 'URN RIGHT INTO R621 FOLLOW R621 TO HATTINGSPRUIT, FROM 821 TO N11, TURN RIGHT N11, FOLLOW N11TO NEWCASTLE
12.2	STREET, FROM TO STANDERTO STREET, FROM HEILDELBURG, OFF RAMP ONT	JOUBERT STREET TURN RIGHT INTO DAN PIE DN (BOTHA STREET), FROM BOTHA STREET T KROG STREET EXIT STANDERTON ON R23 FC	NAAR STREET (R543), URN LEFT INTO LOMB, DLLOW R23 PAS GREYI ANNESBURG, FOLLOW	REET), FROM LAINGSNEK STREET TURN LEFT INTO JOUBERT FROM DAN PIENAAR STREET TURN RIGHT ONTO R23 FOLLOW R23 AARD STREET, FROM LOMBAARD STREET TURN LEFT INTO KROG LINGSTAD, FOLLOW R23 PASS BALFOUR, FOLLOW R23 TO (N3 TO JOHANNESBURG, FROM N3 TURN LEFT ONTO M2, FROM M2 END STREET
	FROM POMERO	Y TAXI (SHEPSTONE STREET) TURN LEFT ON	TO R33 FOLLOW R33 T	O TUGELA FERRY TAXI RANK OFF- LOAD & LOAD AND RETURN
12.3	FROM POMERO DUNDEE, FROM			/ R33 TO HELPMEKAAR, FOLLOW R33 TO WILSON STREET, FROM VICTORIA STREET (R68) TURN LEFT INTO TAXI RANK OFF
12.4	LOAD AND LOAD		IGHT TO MACHIJANE F	N LEFT INTO R33, TURN RIGHT P363(EMZWENI) PASS EMSITHA OFF ROAD OFF LOAD AND LOAD, MKHAMU OFF LOAD AND LOAD, TURN E.
12.5	PASS MOZANE		FF LOAD AND LOAD, FO	LOW R33 PASS BHOVINI TURN LEFT TO P32 OFF LOAD AND LOAD, OLLOW HELPMEKAAR ROAD (P32) AND TURN LEFT P361 PASS RETURN BACK USING THE SAME ROUTE.
12.6	FROM POMERO	IS115184 - POMEROY TO EMTHALENI Y TAXI RANK TURN LEFT INTO R33, FOLLOW F S OFF LOAD AND LOAD, PASS EMTHALENI OF		2287, PASS GORDIN OFF LOAD AND LOAD, GO STRAIGHT WITH D RETURN USING THE SAME ROUTE.
12.7	PICK AND DROF KWAMNYOVU P	, FOLLOW P281 PASS KWASHANGASE PICK A	ND DROP, FOLLOW P2	DW R33, TURN RIGHT INTO P281, FOLLOW P281 PASS ESTHUBINI 181 PASS GUNJANE OFF LOAD AND LOAD, FOLLOW P281 PASS LA OFF LOAD AND LOAD UP TO EMANGWENI, ESDIBE PICK AND
12.8	FROM POMERO LOAD, FOLLOW			R33 THEN TURN RIGHT INTO P281 PASS ESTHUBINI OFFLOAD AND AMNYOVU OFFLOAD AND LOAD, PASS EMZWENI PICK AND DROP
12.9	KZNNRCBC601N PASS GWAMAN D1273 FOLLOW	IS115277 - FROM POMEROY TAXI RANK (SHEF DA PICK AND DROP, PASS MAKHANKANE PICH D1273 PASS EMBONGOLWENI PICK AND DROI	K AND DROP, PASS MC P, PASS ESKHALENI P	N LEFT INTO R33 FOLLOW R33 TO ROAD FOUR PICK AND DROP, JAWENI PICK AND DROP, PASS CHWAKA THEN TURN LEFT INTO ICK AND DROP PASS ESDAKENI PICK AND DROP, PASS ND DROP AND RETURN BACK USING THE SAME ROUTE.
12.10	KZNNRCBC601N GWAMANDA PIC	IS115308 - FROM POMEROY TAXI RANK (SHEF IX AND DROP, PASS MAKHANKANE PICK AND PASS EMBONGOLWENI PICK AND DROP, PAS	STONE STREET) TURI DROP, PASS MQAWEN	N LEFT INTO R33 FOLLOW R33 UP TO ROAD FOUR PICK AND DROP II PICK AND DROP, PASS CHWAKA THEN TURN LEFT INTO D1273 JRN RIGHT TO KWAGXOBANYAWO PICK AND DROP AND RETURN
12.11	FROM POMERO GWAMANDA PIC		N LEFT P365 PASS NTI	R33 TO ROUD FOUR PICK AND DROP TURN LEFT INTO P365 LI PICK AND DROP PASS EHAWINI, EMNGENI, EMAZABELA,
12.12	FROM POMERO AND DROP, PAS PASS EMBONGO	S MAKHANKANE PICK AND DROP, PASS MQA	WENI PICK AND DROP DLLOW D1273 THEN TU	33 TO ROAD FOUR PICK AND DROP, FOLLOW GWAMANDA PICK PASS CHWAKA THEN TURN LEFT INTO D1273 FOLLOW D1273 JRN RIGHT KWADUMA PICK AND DROP PASS OSIZWENI PICK AND



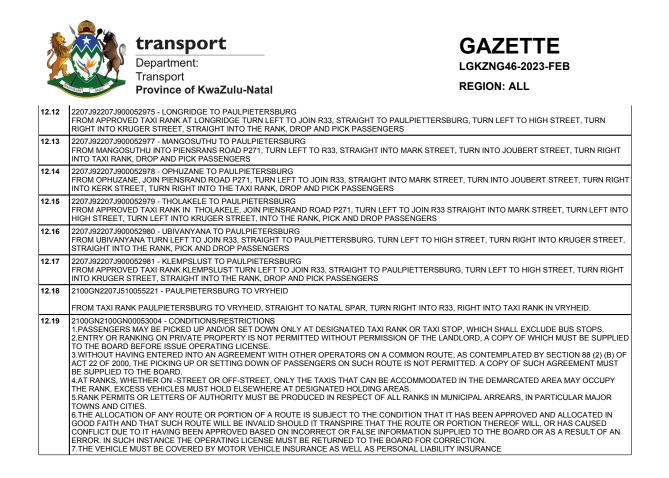


REGION: ALL

KZPRERC2802469 - POMEROY TO GREYTOWN FROM GREYTOWN TAXI RANK (SHEPSTONE STREET) TURN LEFT INTO R33 FOLLOW R33 PASS TUGELA FERRY PASS KOPI, PASS KEATES DRIFT, PASS NGOME AND DROP OFF, FOLLOW R33 THEN TURN RIGHT INTO R74, FOLLOW R74 AND TURN LEFT INTO BELL STREET AND TURN LEFT INTO SARGEANT STREET UP TO GREYTOWN TAXI RANK DROP OFF AND PICK UP AND RETURN USING THE SAME ROUTE.

		transport Department: Transport Province of KwaZulu-Natal		GAZETTE LGKZNG46-2023-FEB REGION: ALL
1)	Application Nur	nber: APP0150896	2)	Gazette Number: LGKZNG46-2023-FEB
3)	Applicant: P GA ID NO. 68100756 Association: OS		4)	Applicant Address: P.O BOX 60697 MADADENI NEWCASTLE 2951
5)	Existing Licenc ID NO. NOT APP	e Holder: NOT APPLICABLE PLICABLE	6)	Existing Licence Holder Address: NOT APPLICABLE
7)	Type of applica	tion: NEW OPERATING LICENCE	8)	Operating Licence Number: LGKZN0103000324
9)	Vehicle Type: N	IINIBUS	10)	1 X 14 (SEATED) + 0 (STANDING)
11)	Region: AMAJU	BA		
12.1	2100F57100LX10	0047419 - OSIZWENI TO MADADENI		
	FROM OSIZWEN	NI TOWNSHIP ALL UNITS TO MADADENI TOWNSHIP ALL	L SECTIONS A	ND RETURN.
12.2	FROM OSIZWEN HARDING STRE		Ight into ale	REET TAXI RANK) BERT WESSELS STREET, RIGHT INTO HARDWICK, LEFT INTO HT INTO VOORTREKKER STREET, RIGHT INTO TERMINUS STREET

	transport Department: Transport Province of KwaZulu-Natal		GAZETTE LGKZNG46-2023-FEB REGION: ALL		
1)	Application Number: APP0150907	2)	Gazette Number: LGKZNG46-2023-FEB		
.,	Applicant: SS MBATHA ID NO. 9706175873085 Association: ZAMOKUHLE TAXI ASSOCIATION (PAULPIETERS)	4)	Applicant Address: P.O BOX 9 PAULPIETERSBURG 3180		
	Existing Licence Holder: ME MBATHA ID NO. 5601125510081	6)	Existing Licence Holder Address: P O BOX 9 PAULPIETERSBURG KWAZULU- NATAL 3180		
	Type of application: DECEASED TRANSFER AND NEW OPERATIN LICENCE	G 8)	Operating Licence Number: LGKZN0303000948		
9)	Vehicle Type: MINIBUS	10)	1 X 15 (SEATED) + 0 (STANDING)		
11)	Region: UTHUKELA				
12.1	2207J82100GN00052995 - LUNERBURG TO PAULPIETERSBURG FROM APPROVED TAXI RANK AT LUNERBURG TO APPROVED TAXI IN PA TO MIDDLE STREET, TURN LEFT STRAIGHT TO KRUGER STREET, STRA	AULPIETTEF IGHT INTO T	SBURG FROM LUNERBURG TO JOIN MARK STREET, TURN RIGHT THE RANK, DROP AND PICK PASSENGERS.		
12.2	2207J82100GN00052998 - LUTHILUNYE TO PAULPIETERSBURG FROM APPROVED TAXI RANK AT LUNTHILUNYE TO APPROVED TAXI RA RIGHT TO MIDDLE STREET, TURN LEFT STRAIGHT TO KRUGER STREET				
12.3	2100GN2100F510052999 - FROM PAULPIETTERSBURG TO NEWCASTLE FROM PAULPIETTERSBURG TAXI RANK AT KRUGER STREET, TURN RIG STREET, JOIN R33, STRAIGHT ON WITH R33, TURN RIGHT TO R34, PASS PASSENGERS, STRAIGHT WITH VOORTREKKER STREET, TURN LEFT W NEWCASTLE TAXI RANK, DROP AND PICK PASSENGERS.	OSIZWENI,	AND DROP PASSENGERS, PASS MADADENI AND DROP		
12.4	2100GN21004R10053000 - PAULPIETTERSBURG TO DURBAN FROM PAULPIETTERSBURG TAXI RANK AT KRUGER STREET TO DURBA LEFT TO HIGH STREET TO JOIN R33, PASS STILWATER, STRAIGHT INTO PASSENGERS, PASS TUGELA FERRY TAXI RANK AND DROP PASSENGE STRAIGHT INTO THE RANK AND DROP PASSENGERS PASS COLENSO S PASSENGERS, PASS PIETERMARITZBURG AND DROP PASSENGERS, P/ AND R102, PASS NORTH COAST, STRAIGHT TO ALICE STREET, TURN LI INTO NEW DURBAN STATION, DROP AND PICK PASSENGERS.	R33 TO DU RS, PASS C TREET INTC ASS MARIAN	NDEE, TURN RIGHT INTO R33, PASS POMEROY AND DROP OLENSO ROAD INTO R74, TURN LEFT R33 INTO COKEY STREET,) R74, TURN LEFT R33, THROUGH TO NEW HANOVER AND DROP IHILL TOLL PLAZA, INTO N3, STRAIGHT TO DURBAN PASS N3 OR M4		
	2100GN11008Z10053002 - PAULPIETTERSBURG TO JOHANNESBURG FROM PAULPIETTERSBURG TAXI RANK TURN RIGHT TO KRUGER STREET, TURN LEFT TO JOUBERT STREET, TURN RIGHT TO MARK STREET, INTO R33, PIET RETIEF TAXI RANK AND DROP PASSENGERS, TURN TO N2 FROM R33, PASS KERK STREET, PIET RETIEF TO ERMELO AND DROP PASSENGERS, N2 FROM ERMELO, TURN RIGHT TO BORDER STREET, TURN LEFT INTO WEDGE WOOD LANE, TURN RIGHT INTO SULTEN STREET, TURN LEFT INTO JOUBERT STREET, RIGHT INTO ENNIS STREET, PASS ERMELO TAXI RANK AND DROP PASSENGERS, LEFT INTO OOSTHUIZEN STREET, RIGHT INTO BETHAL AT ROAD N17, FROM BETHAL TAXI RANK AND DROP PASSENGERS, GO STRAIGHT INTO SCHEEPERS STREET, RIGHT INTO DANWAL STREET, TURN RIGHT AND TAKE THE N17 TO RICHARD, FROM TRICHARD AND DROP PASSENGERS, GO STRAIGHT INTO SCHEEPERS STREET, RIGHT VOORTREKKER STREETAND USING THE N17 GO TO KINGROSS TAXI RANK AND DROP PASSENGERS, FROM KINGROSS TAXI RANK USE THE MAIN ROAD AND GO STRAIGHT TO LEANDRA TAXI RANK AND DROP PASSENGERS, FROM KINGROSS TAXI RANK USE THE MAIN ROAD AND GO STRAIGHT TO LEANDRA TAXI RANK AND DROP PASSENGERS, FROM KINGROSS TAXI RANK USE THE MAIN ROAD AND GO STRAIGHT TO LEANDRA TAXI RANK AND DROP PASSENGERS, FROM KINGROSS TAXI RANK USE THE MAIN ROAD AND DROP PASSENGERS WITH THE R29 AND PASS DEVON, FROM SPRINGS USING THE ERMELO ROAD, GO STRAIGHT TO THE R29, TURN RIGHT WITH R29, INTO PAUL KRUGER STREET AND THEN GO STRAIGHT TO BENONI USING THE R29, TURN LEFT TO MAIN REEF ROAD TURN RIGHT TO MAIN REEF ROAD, LEFT INTO THE R23 USING THE HEIDELBERG ROAD, RIGHT AT THE M56 LINCOLAR CAD, TURN RIGHT TO DAGERHAM ROAD, TURN LEFT TO BOLTON ROAD, TURN TO LIVERPOOL ROAD, TURN RIGHT TO THE M56, LINCOLN ROAD, LEFT INTO COMMISSION STREET TO BOKSBURG TAXI RANK AND DROP PASSENGERS, FROM GERMISTON TAXI RANK, GO STRAIGHT, RAND ROAD, TURN RIGHT TO AUKAY STREET TO GERMISTON TAXI RANK, DROP AND PICK PASSENGERS, FROM GERMISTON TAXI RANK, GO STRAIGHT, RAND ROAD, TURN RIGHT TO AUKAY STREET CEFT INTO THE M2 TO JOHANNESBURG, GO STRAIGHT ON THE M2 TO JOHANNESBURG AND TURN RIGHT TO AUKAY STREET				
12.6	2207J92207J900052972 - BILANYONI TO PAULPIETERSBURG. FROM PIENSRAND ROAD P271, VIA NGWANYA, TURN LEFT TO JOINR33, INTO KRUGER STREET RIGHT INTO TAXI RANK, PICK AND DROP PASSE		INTO MARK STREET, TURN LEFT INTO HIGH STREET, TURN LEFT		
12.7	2207J92207J900052976 - APPROVED TAXI RANK AT LUJOJWANA TO APP	ROVED TAX	I RANK IN PAULPIETTERSBURG.		
	FROM LUJOJWANA, PIENSRAND ROAD P271, TURN LEFT TO JOIN R33, S RIGHT INTO THE TAXI RANK, DROP AND PICK PASSENGERS.	STRAIGHT IN	ITO MARK STREET, TURN LEFT INTO JOUBERT STREET, TURN		
12.8	PASSENGERS. FROM PIENSRAND ROAD P271, TURN LEFT TO JOIN R33, STRAIGHT TO	FROM PIENSRAND ROAD P271, TURN LEFT INTO HIGH STREET, TURN LEFT INTO KRUGER STREET INTO THE TAXI RANK, PICK AND DROP			
12.9	STREET, TURN RIGHT INTO THE TAXI RANK AT KRUGER STREET, DROP 2207J92207J900052970 - MDWADLAZA TO PAULPIETERSBURG FROM MDWADLAZA INTO PIENSRAND P271,TURN LEFT TO JOIN R33, ST				
12.10	2207J92207J90052973 - DUMBE TO PAULPIETRSBURG FROM DUMBE LOCATION TURN RIGHT TO JOIN R33, STRAIGHT INTO MA STREET, RIGHT INTO THE TAXI RANK, PICK AND DROP PASSENGERS				
12.11	2207J92207J900052974 - NKEMBENI TO PAULPIETERSBURG FROM APPROVED TAXI RANK AT NKEMBENI TO APPROVED TAXI RANK FROM PIENSRAND ROAD P271 TURN LEFT TO JOIN PAULPIETERSBURG STRAIGHT INTO MARK STREET, TURN INTO HIGH STREET, TURN LEFT I PASSENGERS	FROM THO	LAKELE JOIN PIENSRAND ROAD P271, TURN LEFT TO JOIN R33,		
	FROM PIENSRAND ROAD P271, TURN LEFT TO JOIN R33, STRAIGHT TO STREET, TURN RIGHT INTO THE TAXI RANK, PICK AND DROP PASSENG		ET, TURN INTO JOUBERT STREET, TURN RIGHT INTO KERK		



		transport Department: Transport Province of KwaZulu-Natal		GAZETTE LGKZNG46-2023-FEB REGION: ALL
1)	Application Nun	nber: APP0150914	2)	Gazette Number: LGKZNG46-2023-FEB
3)	Applicant: TG H ID NO. 71061006 Association: BE		4)	Applicant Address: P.O BOX 397 BERGVILLE 3350
5)	Existing Licence ID NO. NOT APP	e Holder: NOT APPLICABLE PLICABLE	6)	Existing Licence Holder Address: NOT APPLICABLE
7)	Type of applicat	ion: NEW OPERATING LICENCE	8)	Operating Licence Number: NOTAVAILABLE
9)	Vehicle Type: M	INIBUS	10)	1 X 15 (SEATED) + 0 (STANDING)
11)	Region: UTHUK	ELA		
12.1	FROM BERGVILI			RAT STREET, TURN LEFT TO WEST STREET, TURN LEFT TO P11-1, ARK TAXI RANK TO DURBAN AND RETURN ON THE SAME ROUTE.
12.2	FROM STULWAR	0047773 - STULWANE - BERGVILLE NE TAXI RANK STRAIGHT WITH D1355, TURN RIGHT BERGVILLE TAXI RANK AND RETURN ON THE SAME		EFT TO P10-2, TURN TO P11-1, TURN RIGHT TO WEST STREET,
12.3	FROM BERGVILI	0047775 - BERGVILLE TO PIETERMARITZBURG LE TAXI RANK STRAIGHT WITH HIGH STREET, TURN N3, TURN LEFT TO CHURCH STREET, TURN LEFT T		RAT STREET, RIGHT TO SOUTH STREET, TURN LEFT TO P11-1, ZBURG TAXI RANK.

		transport		
25		transport Department:		GAZETTE LGKZNG46-2023-FEB
		Transport		
	Statuturg Statu	Province of KwaZulu-Natal		REGION: ALL
1	••	nber: APP0150921	2)	Gazette Number: LGKZNG46-2023-FEB
,	Applicant: NF P ID NO. 6912101 Association: PC		4)	Applicant Address: P.O BOX 2011 POMEROY
	Existing Licence ID NO. NOT APF	B Holder: NOT APPLICABLE PLICABLE	6)	3020 Existing Licence Holder Address: NOT APPLICABLE
7)	Type of applicat	ion: NEW OPERATING LICENCE	8)	Operating Licence Number: NOTAVAILABLE
	Vehicle Type: M	INIBUS	-, 10)	1 X 15 (SEATED) + 0 (STANDING)
11)	Region: UMZIN	ΥΑΤΗΙ		
	TO WILSON STR LANDMAN STRE HATTINGSPRUIT FROM NEWCAS R103 TO VILLER M2, FROM M2 O ANDERSON STR COMMISSIONER STREET TURN L	IEET, DUNDEE, FROM WILSON ST TURN LEFT INTO VICT ET (R68), FROM KARL LANDMAN STREET FOLLOW R68, FOLLOW R621 TO DANNHAUSER, FROM DANNHAUSER TLE TURN LEFT ONTO R34 (MEMEL), FOLLOW R34 TO ME S, FROM VILLERS TURN RIGHT ONTO N3, FOLLOW N34 FF- RAMP ONTO SIEMERT ROAD (M31), FROM SIMERT R0 IEET, FROM ANDERSON STREET TO NUGGET STREET, F STREET TURN RIGHT ONTO RS STREET, F	ORIA STREE FROM R68 1 FOLLOW R6 EMEL, FOLLO O HEIDELBL OAD (M31) F FROM NUGG RISSIK STR	NTO R33 POMEROY FOLLOW R33 TO HELPMEKAAR, FOLLOW R33 ET (R68), FROM VICTORIA STREET TURN RIGHT INTO KARL URN RIGHT INTO R621, FOLLOW R621 TO HATTINGSPRUIT, FROM 521 TO N11 TURN RIGHT ONTO N11 FOLLOW N11 TO NEWCASTLE, DW R34 TO VREDE, FOLLOW R34 TO COMELIA (R103), FOLLOW IRG, FOLLOW N3 TO JOHANNESBURG, FROM N3 TURN LEFT ONTO OLLOW INTO END STREET, FROM END STREET OFF RAMP ONTO ET STREET TURN LEFT INTO COMMISSIONER STREET (R24), FROM EET (M9) TURN RIGHT INTO DEVILLERS STREET, FROM DEVILLERS RD STREET JOHANNESBURG RAILWAY STATION TAXI RANK.
	ALTERNATIVE 2 TO WILSON STR LANDMAN STRE HATTINGSPRUIT BYPASS, FROM STREET, FROM TO STANDERTO STREET, FROM HEILDELBURG, J	FROM POMEROY TAXI RANK (SHEPSTONE STREET) TU IEET, DUNDEE, FROM WILSON STREET TURN LEFT INTO ET (R68), FROM KARL LANDMAN STREET FOLLOW R68, FOLLOW R621 TO DANNHAUSER, FROM DANNHAUSER NEWCASTLE BYPASS FOLLOW N11 TO VOLKSRUS (LAIN JOUBERT STREET TURN RIGHT INTO DAN PIENAAR STR IN (BOTHA STREET), FROM BOTHA STREET TURN LEFT KROG STREET EXIT STANDERTON ON R23 FOLLOW R23) VICTORIA S FROM R68 T FOLLOW R6 IGSNEK STR REET (R543), INTO LOMBA PAS GREYL RG, FOLLOW	NTO R33 POMEROY, FOLLOW R33 TO HELPMEKAAR, FOLLOW R33 STREET (R68), FROM VICTORIA STREET TURN RIGHT INTO KARL URN RIGHT INTO R621 FOLLOW R621 TO HATTINGSPRUIT, FROM 521 TO N11, TURN RIGHT N11, FOLLOW N11TO NEWCASTLE (EET), FROM LAINGSNEK STREET TURN LEFT INTO JOUBERT FROM DAN PIENAAR STREET TURN LEFT INTO JOUBERT ARD STREET, FROM LOMBAARD STREET TURN LEFT INTO KROG INGSTAD, FOLLOW R23 PASS BALFOUR, FOLLOW R23 TO N3 TO JOHANNESBURG, FROM N3 TURN LEFT ONTO M2, FROM M2 END STREET
12.2		0053078 - POMEROY TO TUGELA FERRY. Y TAXI (SHEPSTONE STREET) TURN I EET ONTO R33 EOI	LLOW R33 T	O TUGELA FERRY TAXI RANK OFF- LOAD & LOAD AND RETURN
12.3		0053084 - POMEROY TO DUNDEE		
	DUNDEE, FROM			R33 TO HELPMEKAAR, FOLLOW R33 TO WILSON STREET, FROM VICTORIA STREET (R68) TURN LEFT INTO TAXI RANK OFF
12.4	LOAD AND LOAD		IACHIJANE F	N LEFT INTO R33, TURN RIGHT P363(EMZWENI) PASS EMSITHA OFF ROAD OFF LOAD AND LOAD, MKHAMU OFF LOAD AND LOAD, TURN E.
12.5	PASS MOZANE		ND LOAD, FO	OW R33 PASS BHOVINI TURN LEFT TO P32 OFF LOAD AND LOAD, DLLOW HELPMEKAAR ROAD (P32) AND TURN LEFT P361 PASS RETURN BACK USING THE SAME ROUTE.
12.6	FROM POMERO	IS115184 - POMEROY TO EMTHALENI Y TAXI RANK TURN LEFT INTO R33, FOLLOW R33 AND TU S OFF LOAD AND LOAD, PASS EMTHALENI OFF LOAD AN	JRN LEFT D2 ID LOAD ANI	2287, PASS GORDIN OFF LOAD AND LOAD, GO STRAIGHT WITH D RETURN USING THE SAME ROUTE.
12.7	PICK AND DROF KWAMNYOVU P	, FOLLOW P281 PASS KWASHANGASE PICK AND DROP,	FOLLOW P2	W R33, TURN RIGHT INTO P281, FOLLOW P281 PASS ESTHUBINI 81 PASS GUNJANE OFF LOAD AND LOAD, FOLLOW P281 PASS .A OFF LOAD AND LOAD UP TO EMANGWENI, ESDIBE PICK AND
12.8	FROM POMERO LOAD, FOLLOW			R33 THEN TURN RIGHT INTO P281 PASS ESTHUBINI OFFLOAD AND MNYOVU OFFLOAD AND LOAD, PASS EMZWENI PICK AND DROP
12.9	PASS GWAMAN D1273 FOLLOW		OP, PASS MQ SKHALENI PI	
12.10	GWAMANDA PIC	K AND DROP, PASS MAKHANKANE PICK AND DROP, PAS PASS EMBONGOLWENI PICK AND DROP, PASS ESKHALE	SS MQAWEN	N LEFT INTO R33 FOLLOW R33 UP TO ROAD FOUR PICK AND DROP II PICK AND DROP, PASS CHWAKA THEN TURN LEFT INTO D1273 IRN RIGHT TO KWAGXOBANYAWO PICK AND DROP AND RETURN
12.11	FROM POMERO GWAMANDA PIC		65 PASS NTI	R33 TO ROUD FOUR PICK AND DROP TURN LEFT INTO P365 LI PICK AND DROP PASS EHAWINI, EMNGENI, EMAZABELA,
12.12	FROM POMERO AND DROP, PAS PASS EMBONG	S MAKHANKANE PICK AND DROP, PASS MQAWENI PICK	AND DROP, 273 THEN TU	33 TO ROAD FOUR PICK AND DROP, FOLLOW GWAMANDA PICK PASS CHWAKA THEN TURN LEFT INTO D1273 FOLLOW D1273 RN RIGHT KWADUMA PICK AND DROP PASS OSIZWENI PICK AND RN BACK USING THE SAME ROUTE.





REGION: ALL

3 KZPRERC2802469 - POMEROY TO GREYTOWN FROM GREYTOWN TAXI RANK (SHEPSTONE STREET) TURN LEFT INTO R33 FOLLOW R33 PASS TUGELA FERRY PASS KOPI, PASS KEATES DRIFT, PASS NGOME AND DROP OFF, FOLLOW R33 THEN TURN RIGHT INTO R74, FOLLOW R74 AND TURN LEFT INTO BELL STREET AND TURN LEFT INTO SARGEANT STREET UP TO GREYTOWN TAXI RANK DROP OFF AND PICK UP AND RETURN USING THE SAME ROUTE.

		transport Department: Transport Province of KwaZulu-Natal		GAZETTE LGKZNG46-2023-FEB REGION: ALL
1)	Application Nur	nber: APP0150926	2)	Gazette Number: LGKZNG46-2023-FEB
3)	Applicant: PM N ID NO. 84021957 Association: ST		4)	Applicant Address: P OP BOX 4555 KWADUKUZA 4450
5)	Existing Licence ID NO. NOT APP	e Holder: NOT APPLICABLE [•] LICABLE	6)	Existing Licence Holder Address: NOT APPLICABLE
7)	Type of applicat	ion: NEW OPERATING LICENCE	8)	Operating Licence Number: NOTAVAILABLE
9)	Vehicle Type: M	INIBUS	10)	1 X 15 (SEATED) + 0 (STANDING)
11)	Region: ILEMBE			
12.1	FROM STANGER GLEDOWMILL R PASS MTUNZINI PROCEED AND	OAD, TURN LEFT INTO R102 PASSING MANDINI , , PASS EMPANGENI USING R102 JOIN N2 TO MTUI TURN RIGHT INTO P55/2 PROCEED TO OPHONDV	GINGINDLOVU AND BATUBA PASS HLU VENI AND DROP OI	REET, TURN LEFT INTO BALCOMB STREET, TURN RIGHT INTO TURN LEFT INTO R66, TURN RIGHT INTO R102 TO MTHUNZINI, JHLUWE, PASS MKHUZE, TURN RIGHT INTO P522/1 PASS JOZINI FF PASSENGERS PROCEED AND JOIN R22, PROCEED UNTIL ASSENGERS AND BACK TO STANGER TAXI RANK)
12.2	22027Q2202HJ00191826 - STANGER TO BALLITO BAY. FROM STANGER TAXI RANK AT THE CORNER OF CATO AND BALCOMB STREET, TURN LEFT INTO BALCOMB STREET, TURN RIGHT INTO GLEDOWMILL ROAD, TURN RIGHT INTO R102 PASS NTSHAWINI, MELLVILLE, GROUTVILLE START PICKING UP AND DROPPING OFF AT ETETE PROCEED TO SHAKASKRAAL RAILWAY STATION (PICK AND DROP) PROCEED AND TURN LEFT INTO SALT ROCK ROAD CROSS N2 FREEWAY PROCEED PASS SIZANI SCHOOL, PASS SHELL GARAGE, PASS SALT ROCK HOTEL, JOIN DOLPHIN CRESCENT ROAD, JOIN OCEAN DRIVE, JOIN DOLPHIN CRESCENT PROCEED AND TURN RIGHT INTO COMPENSATION BEACH BOULEVARD ROAD PROCEED AND TURN INTO TAXI STOP NEXT TO SPAR (DROP OFF AND PICK UP PASSENGERS), RETURN USING COMPENSATION BEACH BOULEVARD ROAD, TURN LEFT TO JOIN HAWKINS ROAD, LEFT INTO BALLITO BRIVE PASS CALTEX GARAGE PROCEED TO A TRAFFIC CIRCLE AND TURN LEFT INTO BALLITO BUSINESS PARK (DROP OFF AND PICK UP PASSENGERS) RETURN TO STANGER TAXI RANK USING BALLITO DRIVE TURN LEFT TO JOIN ALBERT LUTHULI STREET, TURN RIGHT INTO BALCOMB STREET AND TURN PASS UMHLALI POLICE STATION, PASS STANGER POLICE STATION JOIN ALBERT LUTHULI STREET, TURN RIGHT INTO BALCOMB STREET AND TURN LEFT INTO STANGER TAXI RANK (DROP OFF AND PICK UP PASSENGERS).			
12.3		0191820 - STANGER TO PIETERMARITZBURG.	,	
	FROM STANGER TAXI RANK RIGHT AT THE CORNER OF CATO AND BALCOMB STREET, TURN RIGHT INTO BALCOMB STREET, TURN LEFT INTO CATO STREET, TURN RIGHT INTO MAHTMA GHANDI STREET WHICH BECOMES ALBERT LUTHULI STREET, JOIN R74, PASS MAPHUMULO, PASS KRANSKOP AND PROCEED WITH R74 PROCEED AND TURN LEFT INTO R33 PROCEED PASSING SEVEN OAK, PASS NEW HANOVER PROCEED WITH R33 AND TURN LEFT TO BHAMBATHA ROAD WHICH BECOMES DR CHOTA MOTALA ROAD BECOMING CHURCH STREET TURN LEFT TO PIETERMARITZBURG TAXI RANK (DROP OFF AND PICK UP PASSENGERS TO STANGER TAXI RANK USING THE SAME ROUTE).			
12.4	22027Q2206W10	0191815 - STANGER TO DARNALL		
	FROM STANGER TAXI RANK AT THE CORNER OF CATO STREET AND BALCOMB STREET, TURN LEFT INTO BALCOMB STREET, TURN RIGHT INTO GLEDOWMILL ROAD, TURN LEFT INTO R102 TURN LEFT INTO D159 CROSS RAILWAY BRIDGE (PICK AND DROP PASSENGERS) PROCEED AND TURN RIGHT, CROSS A BRIDGE TOWARDS HULLET SUGARMILL DROP OFF AND PICK UP PASSENGERS AT THE CORNER OF NALLAH AND SAMARDEE ROAD IN DARNALL.			
12.5	22027Q2209QU1	0191818 - STANGER TO MANDENI.		
	FROM STANGER TAXI RANK AT THE CORNER OF CATO AND BALCOMB STREET, TURN LEFT INTO BALCOMB STREET, TURN RIGHT INTO GLEDOWMILL ROAD, TURN LEFT TO JOIN R102 PROCEED PASSING NEWGEUDELAND, DARNAL, ZINKWAZI, FORT PEARSON TUGELA, TURN LEFT TO JOIN D258 PROCEED AND TURN RIGHT INTO P459 PROCEED AND TURN LEFT AT THE SET OF ROBOTS, PROCEED AND TURN LEFT INTO MANDENI TAXI RANK, DROP OFF PASSENGERS AND PICK UP PASSENGERS TO STANGER TAXI RANK USING THE SAME ROUTE.			INKWAZI, FORT PEARSON TUGELA, TURN LEFT TO JOIN D258 ROBOTS, PROCEED AND TURN LEFT INTO MANDENI TAXI RANK,
12.6	22027Q220HJ00	197122 - STANGER TO BALLITO BAY.		
	FROM STANGER TAXI RANK AT THE CORNER OF CATO AND BALCOMB STREET, TURN LEFT INTO BALCOMB STREET, TURN RIGHT INTO GLEDOWMILL ROAD, TURN RIGHT INTO R102 PASS NTSHAWINI, MELLVILLE, GROUTVILLE START PICKING UP AND DROPPING OFF AT ETETE PROCEED TO SHAKASKRAAL RAILWAY STATION (PICK AND DROP) PROCEED AND TURN LEFT INTO SALT ROCK ROAD CROSS N2 FREEWAY PROCEED PASS SIZANI SCHOOL, PASS SHELL GRAGE, PASS SALT ROCK HOTEL, JOIN DOLPHIN CRESCENT ROAD, JOIN OCEAN DRIVE, JOIN DOLPHIN CRESCENT PROCEED AND TURN RIGHT INTO COMPENSATION BEACH BOULEVARD ROAD PROCEED AND TURN INTO TAXI STOP NEXT TO SPAR (DROP OFF AND PICK UP PASSENGERS), RETURN USING COMPENSATION BEACH ROAD, TURN LEFT TO JOIN HAWKINS ROAD, LEFT INTO BALLTO DRIVE PASS CALTEX GARAGE PROCEED TO A TRAFFIC CIRCLE AND TURN LEFT TO DBALLTO BUSINESS PARK (DROP OFF AND PICK UP PASSENGERS) RETURN TO STANGER TAXI RANK USING BALLTO DRIVE TURN LEFT TO JOIN ALBERT LUTHULI STREET, TURN RIGHT INTO BALCOMB STREET AND TURN LEFT INTO STANGER TAXI RANK (DROP OFF AND PICK UP PASSENGERS).			
12.7	FROM STANGER STATION JOIN F		JRN RIGHT INTO N	HIEF ALBERT STREET PROCEED STANGER PASSING POLICE TSHAWINI AREA THEN LEFT AT MAGANGA COTTAGE TO DROP AND
12.8	FROM STANGER	IS112363 - STANGER TO THEMBENI ONE TAXI RANK TURN LEFT TO BALCOMB STREET TI HEMBENI ONE (MJOSTY STOP) TO DROP OFF ANE	JRN RIGHT TO R10 D PICK UP PASSEN	2, TURN LEFT BEFORE PASSING GROUTVILLE HIGH SCHOOL THEN IGERS AND RETURN TO STANGER TAXI RANK ON THE SAME
12.9	FROM STANGER MILL ROAD PAS	SING GLEDOW SUGAR MILL DROP OFF PASSENG	ERS TO GLEDOW	ELEDOW MILL ROAD CROSS R102 THEN PROCEED ALONG GLEDOW MINI MARKET AND DROP OFF AND PICK UP PASSENGERS ERS AND RETURN TO STANGER TAXI RANK IN THE SAME ROUTE.
12.10	FROM STANGER PROCEED TO B	LYTHEDALE BEACH TO DROP OFF AND PICK UP F		DOW MILL ROAD TURN LEFT INTO R102 TURN RIGHT INTO R74 RETURN TO STANGER TAXI RANK ON THE SAMEROUTE.
12.11	FROM STANGER	IS112456 - STANGER TO NEWGEELERLAND R TAXI RANK LEFT BALCOMB STREET, TURN RIGH ND DROP OFF AND PICK UP PASSENGERS AND R		L ROAD TURN RIGHT TO R102 TURN RIGHT INTO NEW ER TYAXI RANK ON THE SAME ROUTE.

		transport Department:	GAZETTE LGKZNG46-2023-FEB
R		Transport Province of KwaZulu-Natal	REGION: ALL
12.12	FROM STANGER MAHATMA GANI INTO SHAKAVIL	DI ROAD TURN RIGHT INTO CATO STREET ALONG SHA	LEFT INTO GLEDOW MILL RAOD TURN RIGHT INTO KING SHAKA, TURN LEFT INTO KAVILLE, DROP OFF PASSENGER AND PICK UP TURN LEFT TO BAUHINIA RIGHT RIGHT TO MAFAVUKE, RIGHT TO NOBAMBA RIGHT TO MFECANE AND DROP IK ON THE SAME ROUTE.
12.13	FROM STANGER	IS112518 - STANGER TO LINDELANI R TAXI RANK RIGHT INTO BALCOMB STREET LEFT INTO O LINDELANI ROAD DROP OFF AND PICK UP PASSENO) GLEDMILL ROAD, TURN RIGHT INTO KING SHAKA PROCEED INTO DOESBURG GERS AND RETURN TO STANGER TAXI RANK ON THE SAME ROUTE.
12.14	FROM STANGER DOESBURGH R		D GLEDOMILL ROAD, TURN RIGHT INTO KING SHAKA ROAD PROCEED ALONG IPUMELELO CLINIC LEFT INTO DORINGKOP DROP AND PICK UP PASSENGERS
12.15	FROM STANGER GROUTVILLE CL	IS112580 - STANGER TO CHARLOTEDALE ₹ TAXI RANK, TURN RIGHT INTO GLEDOW MILL ROAD, INIC PASS ALDENVILLE PRIMARY SCHOOL PASS THE ICK UP AND DROP PASSENGERS AND RETURN TO ST	TURN RIGHT INTO R102 PROCEED ALONG R102,, TURN LEFT AND PASS CHARLOTEDALE RAILWAY STATION, TURN LEFT TO CHARLOTEDALE INFORMAL ANGER TAXI RANK ON THE SAME ROUTE.
12.16	FROM STANGER RIGHT TO R102	PASSING CRANBROOK ROAD PROCEED ALONG CRAN	IIEF ALBERT STREET PROCEED PASSING STANGER POLICE STATION, TURN IBOOK ROAD AND PASS ZILUNGISELE PRIOMARY SCHOOL AND MGIGIMBE D DROP PASSENGERS AND RETURN TO STANGER TAXI RANK ON THE SAME
12.17	FROM STANGER NOKUKHANYA L		LEFT TO ALBERT LUTHULI STREET JOIN R102 PROCEED AND TURN RIGHT TO AT THE T JUNCTION PASS THE GRAVE YARD AT MELANDA TO DROP OF AND E SAME ROUTE.
12.18	FROM STANGER STRAIGHT UNTI FREEWAY, TUR	L YOU JOIN N2 SOUTH FREEWAY PROCEED AND TURI	O GLEDOW MILL ROAD, LEFT TO R102 TURN RIGHT TO JOIN R74 PROCEED N TO THE FIRST LEFT TURN OFF, TURN RIGHT TO D226 AND CROSS OVER N2 NO ETHEMBENI TWO DROP OFF AND PICK UP PASSENGERS AND RETURN TO
12.19	FROM STANGER STATION TURN		INTO CHIEF ALBERT LUTHULI STREET PROCEED PASSING STANGER POLICE D PASS UNDERNEATH THE BRIDGE PROCEED STRAIGHT TO TINLEY MANOR STANGER TAXI RANK ON THE SAME ROUTE.
12.20	FROM STANGER		RIGHT TO GLEDOW MILL TURN LEFT TO R102 NORTH, PROCEED STRAIGHT AXWELL TURN RIGHT TO COMMERCIAL ROAD AND TURN RIGHT INTO JRN TO STANGER TAXI RANK ON THE SAME ROUTE.
12.21	FROM STANGER JOIN N2 NORTH	FREEWAY PASS MTHUNZINI TOLL PLAZA, PROCEED U	HT INTO GLEDOW MILL ROAD LEFT INTO R102 RIGHT INTO R74 PROCEED TO JUTIL TURN RIGHT TO JOIN TO JOIN R618 TURN LEFT TO INYATHI ROAD AND RETURN TO STANGER TAXI RANK ON THE SAME ROUTE.
12.22	FROM STANGER INTO R74 PASS TURN LEFT TO 0	STANGER KEARSENEY, DROP OFF PASSENGERS PAS	N LEFT TO GLEDOW MILL TURN RIGHT INTO KING SHAKA STREET TURN LEFT IS KWANYONGO SPAZA SHOP AT MADUNDUBE AND DROP OF PASSENGERS AMBINI STOP AT MADUNDUBE, DROP OFF AND PICK UP AT RETURN TO
12.23	FROM STANGER		O GLEDOW MILL ROAD, TURN RIGHT TO KING SHAKA ROAD PROCEED ALONG ASSENGERS AND RETURN TO STANGER TAXI RANK ON THE SAME ROUTE.
12.24	FROM STANGER STATION, TURN		TO CHIEF ALBERT LUTHULI STREET PROCEED PASSING STANGER POLICE ON COMPENSATION ROAD PROCEED TO DRIEFONTEIN TAXI RANK DROP AND E SAME ROUTE.
12.25	FROM STANGER ALONG R102 TU	RN LEFT SALT ROCK ROAD AND CROSSOVER N2 FRE RS PASSING CBD TO BP GARAGE TO SHEFIELD BEAC	RIGHT TO GLEDOW MILL ROAD PROCEED AND TURN RIGHT TO JOIN R102 EWAY INTO SHEFIELD BEACH ROAD PROCEED SHEFIELD BEACH ROAD DROP H DROP OFF AND PICK UP PASSENGERS AND RETURN TO STANGER TAXI RANK
12.26	FROM STANGER R74, PROCEED		N LEFT INTO GLEDOW MILL ROUTE, RIGHT INTO KING SHAKA STREET LEFT INTO DWN TAXI RANK DROP OFF AND PICK UP PASSENGERS RETURN TO STANGER
2.27	FROM STANGER		T INTO CHIEF ALBERT LUTHULI PROCEED PASSING STANGER POLICE STATION AND PICK UP PASSENGER AND RETURN TO STANGER TAXI RANK ON THE
12.28	KZNNRCBC601N FROM STANGER R102 TURN RIG	IS113138 - STANGER TO SHOMBELA R TAXI RANK TURN INTO BALCOMB STREET TURN LEF HT TO ZIHLABATHINI PASSING LLOYD SCHOOL TURN I D STANGER TAXI RANK ON THE SAME ROUTE.	T INTO CHIEF ALBERT STREET PASSING STANGER POLICE STATION TURN INTO LEFT PROCEED TO SHOMBELA TOWNSHIP DROP OFF AND PICK UP PASSENGER
12.29	KZNNRCBC601N FROM STANGER R102 TURN RIG	IS113169 - STANGER TO NKOBONGO R TAXI RANK TURN INTO BALCOMB STREET TURN LEF	T INTO CHIEF ALBERT STREET PASSING STANGER POLICE STATION TURN INTO TOWNSHIP DROP OFF AND PICK UP PASSENGER AND RETURN TO STQANGER
12.30	KZNNRCBC601N FROM STANGER R102 INTO SHAR	IS113200 - STANGER TO SHAKASKRAAL (NKOBONGO) R TAXI RANK TURN INTO BALCOMB STREET TURN LEF	T INTO CHIEF ALBERT STREET PASSING STANGER POLICE STATION TURN INTO DCEED TO NKOBONGO TOWNSHIP DROP OFF AND PICK UP PASSENGER AND

		transport Department: Transport Province of KwaZulu-Natal		GAZETTE LGKZNG46-2023-FEB REGION: ALL
12.31	2.31 KZNNRCBC601NS113231 - STANGER TO GROUTVILLE FROM STANGER TAXI RANK TURN INTO BALCOMB STREET TURN LEFT INTO CHIEF ALBERT STREET PASSING STANGER POLICE STATIONTUR TO JOIN R102 PASSING NONHLEVU HIGH SCHOOL AT GROUTVILLE DROP OFF AND PICK UP PASSENGER AND TURN RIGHT TO D393 AT GROU DROP OFF AND PICK UP PASSENGERS AND RETURN TO STANGER TAXI RANK ON THE SAME ROUTE.			
12.32 KZNNRCBC601NS113417 - STANGER TO NYATHIKAZI FROM STANGER TAXI RANK TURN INTO BALCOMB STREET TURN RIGHT GELDOW MILL ROAD, TURN LEFT INTO R102, TURN LEFT TO DA TURN LEFT AND PROCEED NYATHIKAZI PROCEED TO NYATHIKAZI DROP OFF AND PICK UP PASSENGER AND RETURN TO STANGER TA THE SAME ROUTE				
12.33	KZNNRCBC601N	S113479 - STANGER TO HLOMENDLINI		

FROM STANGER TAXI RANK TURN LEFT INTO BALCOMB STREET TURN RIGHT INTO GLEDOW MILL ROAD, TURN LEFT INTO R102 PROCEED, TURN LEFT BDWOOD ROAD PASS BP GARAGE PROCEED HLOMENDLINI TOWNSHIP DROP OF AND PICK UP PASSENGERS AND RETURN TO STANGER TAXI RANK ON THE SAME ROUTE.

		transport Department: Transport Province of KwaZulu-Natal		GAZETTE LGKZNG46-2023-FEB REGION: ALL
1)	Application Num	nber: APP0150927	2)	Gazette Number: LGKZNG46-2023-FEB
3)	Applicant: PM N ID NO. 84021957 Association: ST		4)	Applicant Address: P OP BOX 4555 KWADUKUZA 4450
5)	Existing Licence ID NO. NOT APP	• Holder: NOT APPLICABLE LICABLE	6)	Existing Licence Holder Address: NOT APPLICABLE
7)	Type of applicat	ion: NEW OPERATING LICENCE	8)	Operating Licence Number: NOTAVAILABLE
9)	Vehicle Type: M	INIBUS	10)	1 X 15 (SEATED) + 0 (STANDING)
11)	Region: ILEMBE			
12.1	FROM STANGER GLEDOWMILL RO PASS MTUNZINI, PROCEED AND T	DAD, TURN LEFT INTO R102 PASSING MANDIN PASS EMPANGENI USING R102 JOIN N2 TO M FURN RIGHT INTO P55/2 PROCEED TO OPHON	II ,GINGINDLOVU ANI TUBATUBA PASS HLI IDWENI AND DROP C	REET, TURN LEFT INTO BALCOMB STREET, TURN RIGHT INTO) TURN LEFT INTO R66, TURN RIGHT INTO R102 TO MTHUNZINI, JHLUWE, PASS MKHUZE, TURN RIGHT INTO P522/1 PASS JOZINI IFF PASSENGERS PROCEED AND JOIN R22, PROCEED UNTIL PASSENGERS AND BACK TO STANGER TAXI RANK)
12.2	22027Q2202HJ00191826 - STANGER TO BALLITO BAY. FROM STANGER TAXI RANK AT THE CORNER OF CATO AND BALCOMB STREET, TURN LEFT INTO BALCOMB STREET, TURN RIGHT INTO GLEDOWMILL ROAD, TURN RIGHT INTO R102 PASS NTSHAWINI, MELLVILLE, GROUTVILLE START PICKING UP AND DROPPING OFF AT ETETE PROCEED TO SHAKASKRAAL RAILWAY STATION (PICK AND DROP) PROCEED AND TURN LEFT INTO SALT ROCK ROAD CROSS N2 FREEWAY PROCEED PASS SIZANI SCHOOL, PASS SHELL GARAGE, PASS SALT ROCK HOTEL, JOIN DOLPHIN CRESCENT ROAD, JOIN OCEAN DRIVE, JOIN DOLPHIN CRESCENT PROCEED AND TURN RIGHT INTO COMPENSATION BEACH BOULEVARD ROAD PROCEED AND TURN INTO TAXI STOP NEXT TO SPAR (DROP OFF AND PICK UP PASSENGERS), RETURN USING COMPENSATION BEACH ROAD, TURN LEFT TO JOIN HAWKINS ROAD, LEFT INTO BALLITO DRIVE PASS CALTEX GARAGE PROCEED TO A TRAFFIC CIRCLE AND TURN LEFT INTO BALLITO BUSINESS PARK (DROP OFF AND PICK UP PASSENGERS), RETURN TO STANGER TAXI RANK USING BALLITO DRIVE TURN LEFT TO JOIN N2 PROCEED TURN LEFT TO JOIN SALT ROCK ROAD, TURN RIGHT TO JOIN R102 PASS UMHLALI POLICE STATION, PASS STANGER POLICE STATION JOIN ALBERT LUTHULI STREET, TURN RIGHT INTO BALCOMB STREET AND TURN LEFT INTO STANGER TAXI RANK (DROP OFF AND PICK UP PASSENGERS).			
12.3		191820 - STANGER TO PIETERMARITZBURG.		
	STREET, TURN F AND PROCEED V LEFT TO BHAMB	RIGHT INTO MAHTMA GHANDI STREET WHICH WITH R74 PROCEED AND TURN LEFT INTO R33	BECOMES ALBERT L PROCEED PASSING TALA ROAD BECOMII	EET, TURN RIGHT INTO BALCOMB STREET, TURN LEFT INTO CATO UTHULI STREET, JOIN R74, PASS MAPHUMULO, PASS KRANSKOP SEVEN OAK, PASS NEW HANOVER PROCEED WITH R33 AND TURN NG CHURCH STREET TURN LEFT TO PIETERMARITZBURG TAXI SAME ROUTE).
12.4	22027Q2206W10	0191815 - STANGER TO DARNALL		
	GLEDOWMILL R	DAD, TURN LEFT INTO R102 TURN LEFT INTO D	0159 CROSS RAILWA	REET, TURN LEFT INTO BALCOMB STREET, TURN RIGHT INTO Y BRIDGE (PICK AND DROP PASSENGERS) PROCEED AND TURN PASSENGERS AT THE CORNER OF NALLAH AND SAMARDEE ROAD
12.5	22027Q2209QU1	0191818 - STANGER TO MANDENI.		
	ROAD, TURN LEI PROCEED AND T	FT TO JOIN R102 PROCEED PASSING NEWGEL	JDELAND, DARNAL, Z LEFT AT THE SET OF	RN LEFT INTO BALCOMB STREET, TURN RIGHT INTO GLEDOWMILL INKWAZI, FORT PEARSON TUGELA, TURN LEFT TO JOIN D258 ROBOTS, PROCEED AND TURN LEFT INTO MANDENI TAXI RANK, ING THE SAME ROUTE.
12.6	22027Q220HJ001	197122 - STANGER TO BALLITO BAY.		
	FROM STANGER TAXI RANK AT THE CORNER OF CATO AND BALCOMB STREET, TURN LEFT INTO BALCOMB STREET, TURN RIGHT INTO GLEDOWMILL ROAD, TURN RIGHT INTO R102 PASS NTSHAWINI, MELLVILLE, GROUTVILLE START PICKING UP AND DROPPING OFF AT ETETE PROCEED TO SHAKASKRAAL RAILWAY STATION (PICK AND DROP) PROCEED AND TURN LEFT INTO SALT ROCK ROAD CROSS N2 FREEWAY PROCEED PASS SIZAN SCHOOL, PASS SHELL GARAGE, PASS SALT ROCK HOTEL, JOIN DOLPHIN CRESCENT ROAD JOIN OCEAN DRIVE, JOIN DOLPHIN CRESCENT PROCEED AND TURN RIGHT INTO COMPENSATION BEACH BOULEVARD ROAD PROCEED AND TURN INTO TAXI STOP NEXT TO SPAR (DROP OFF AND PICK UP PASSENGERS), RETURN USING COMPENSATION BEACH ROAD, TURN LEFT TO JOIN HAWKINS ROAD, LEFT INTO BALLTO DRIVE PASS CALTEX GARAGE PROCEED TO A TRAFFIC CIRCLE AND TURN LEFT INTO BALLITO BUSINESS PARK (DROP OFF AND PICK UP PASSENGERS), RETURN TO STANGER TAXI RANK USING BALLITO DRIVE TURN LEFT TO JOIN NALT ROCK ROAD, TURN RIGHT TO JOIN R102 PASS UMHLALI POLICE STATION, PASS STANGER POLICE STATION JOIN ALBERT LUTHULI STREET, TURN RIGHT INTO BALCOMB STREET AND TURN LEFT INTO STANGER TAXI RANK (DROP OFF AND PICK UP PASSENGERS).			
12.7	FROM STANGER STATION JOIN R		TURN RIGHT INTO N	CHIEF ALBERT STREET PROCEED STANGER PASSING POLICE TSHAWINI AREA THEN LEFT AT MAGANGA COTTAGE TO DROP AND
12.8	FROM STANGER	S112363 - STANGER TO THEMBENI ONE TAXI RANK TURN LEFT TO BALCOMB STREET HEMBENI ONE (MJOSTY STOP) TO DROP OFF A	TURN RIGHT TO R1	02, TURN LEFT BEFORE PASSING GROUTVILLE HIGH SCHOOL THEN IGERS AND RETURN TO STANGER TAXI RANK ON THE SAME
12.9	KZNNRCBC601NS112394 - STANGER TO GLEDOW MILL FROM STANGER TAXI RANK TURN LEFT TO BALCOMB STREET TURN RIGHT INTO GLEDOW MILL ROAD CROSS R102 THEN PROCEED ALONG GLEDOW MILL ROAD PASSING GLEDOW SUGAR MILL DROP OFF PASSENGERS TO GLEDOW MINI MARKET AND DROP OFF AND PICK UP PASSENGERS PROCEED TO GLEDOW MILL MINI MARKET AND DROP OFF AND PICK UP PASSENGERS AND RETURN TO STANGER TAXI RANK IN THE SAME ROUTE.			
12.10	FROM STANGER PROCEED TO BL	YTHEDALE BEACH TO DROP OFF AND PICK U		DOW MILL ROAD TURN LEFT INTO R102 TURN RIGHT INTO R74 RETURN TO STANGER TAXI RANK ON THE SAMEROUTE.
12.11	FROM STANGER	S112456 - STANGER TO NEWGEELERLAND TAXI RANK LEFT BALCOMB STREET, TURN RI ND DROP OFF AND PICK UP PASSENGERS AND		LL ROAD TURN RIGHT TO R102 TURN RIGHT INTO NEW SER TYAXI RANK ON THE SAME ROUTE.

transport GAZETTE Department: LGKZNG46-2023-FEB Transport **REGION: ALL** Province of KwaZulu-Natal KZNNRCBC601NS112487 - STANGER TO SHAKAVILLE FROM STANGER TAXI RANK TURN LEFT TO BALCOMB STREET TURN LEFT INTO GLEDOW MILL RAOD TURN RIGHT INTO KING SHAKA, TURN LEFT INTO 12.12 MAHATMA GANDI ROAD TURN RIGHT INTO CATO STREET ALONG SHAKAVILLE, DROP OFF PASSENGER AND PICK UP TURN LEFT TO BAUHUAI RIGHT INTO SHAKAVILLE STREET LEFT TO SCHOOL STREET LEFT TO MDIMA RIGHT TO MAFAVUKE, RIGHT TO NOBAMBA RIGHT TO MFECANE AND DROP OFF AND PICK UP PASSENGERS AND RETURN TO STANGER TAXI RANK ON THE SAME ROUTE. 12.13 KZNNRCBC601NS112518 - STANGER TO LINDELANI ROM STANGER TAXING STANGEN TO EINDEAN BULCOMB STREET LEFT INTO GLEDMILL ROAD, TURN RIGHT INTO KING SHAKA PROCEED INTO DOESBURG ROAD, LEFT INTO LINDELANI ROAD DROP OFF AND PICK UP PASSENGERS AND RETURN TO STANGER TAXI RANK ON THE SAME ROUTE. 12.14 KZNNRCBC601NS112549 - STANGER TO DORINGKOP AZMINGGEOUNI 12349 - STANGER TO DURINGKOF FROM STANGER TAXI RANK RIGHT INTO BALCOMB STREET LEFT INTO GLEDOMILL ROAD, TURN RIGHT INTO KING SHAKA ROAD PROCEED ALONG DOESBURGH ROAD, TURN LEFT TO P10 PASS SHAKAMBULA PASS EMPUMELELO CLINIC LEFT INTO DORINGKOP DROP AND PICK UP PASSENGERS AND RETURN ON TO STANGER TAXI RANK ON THE SAME ROUTE. KZNNRCBC601NS112580 - STANGER TO CHARLOTEDALE FROM STANGER TAXI RANK, TURN RIGHT INTO GLEDOW MILL ROAD, TURN RIGHT INTO R102 PROCEED ALONG R102,, TURN LEFT AND PASS GROUTVILLE CLINIC PASS ALDENVILLE PRIMARY SCHOOL PASS THE CHARLOTEDALE RAILWAY STATION, TURN LEFT TO CHARLOTEDALE INFORMAL SETTELMENT, PICK UP AND DROP PASSENGERS AND RETURN TO STANGER TAXI RANK ON THE SAME ROUTE. 12.15 KZNNRCBC601NS112611 - STANGER TO CRANBROOK FROM STANGER TAXI RANK RIGHT TO BALCOMB STREET LEFT TO CHIEF ALBERT STREET PROCEED PASSING STANGER POLICE STATION, TURN RIGHT TO R102 PASSING CRANBROOK ROAD PROCEED ALONG CRANBOOK ROAD AND PASS ZILUNGISELE PRIOMARY SCHOOL AND MGIGIMBE 12.16 PRIMARY SCHOOL BOTH ON THE LEFT AND AT CRANBROOK PICK AND DROP PASSENGERS AND RETURN TO STANGER TAXI RANK ON THE SAME ROUTE. 12.17 KZNNRCBC601NS112642 - STANGER TO GROUTVILLE REMINDEDGE TABLE FOR THE AND THE OFFECT OF DETAILS AND LEFT TO ALBERT LUTHULI STREET JOIN R102 PROCEED AND TURN RIGHT TO NOKUKHANYA LUTHULI STREET PASS LUTHULI MUSEUM, TURN LEFT AT THE T JUNCTION PASS THE GRAVE YARD AT MELANDA TO DROP OF AND PICK UP PASSENGERS AND RETURN TO STANGER TAXI RANK ON THE SAME ROUTE. KZNNRCBC601NS112673 - STANGER TO ETHEMBENI TWO FROM STANGER TAXI RANK TURN LEFT TO BALCOMB TURN, RIGHT TO GLEDOW MILL ROAD, LEFT TO R102 TURN RIGHT TO JOIN R74 PROCEED STRAIGHT UNTIL YOU JOIN N2 SOUTH FREEWAY PROCEED AND TURN TO THE FIRST LEFT TURN OFF, TURN RIGHT TO D226 AND CROSS OVER N2 FREEWAY, TURN TO THE FIRST RIGHT PALL LAND PASSING B&B TO ETHEMBENI TWO DROP OFF AND PICK UP PASSENGERS AND RETURN TO STANGER TAXI RANK ON THE SAME ROUTE 12.18 KZNNRCBC601NS112704 - STANGER TO TINLEY MANOR 12.19 FROM STANGER TAXI RANK LEFT INTO BALCOMB STREET TURN LEFT INTO CHIEF ALBERT LUTHULI STREET PROCEED PASSING STANGER POLICE STATION TURN RIGHT TO JOIN R102 TURN LEFT TINLEY MANOR ROAD PASS UNDERNEATH THE BRIDGE PROCEED STRAIGHT TO TINLEY MANOR PICK UP AND DROP OFF AND PICK UP PASSENGERS AND RETURN TO STANGER TAXI RANK ON THE SAME ROUTE. KZNNRCBC601NS112735 - STANGER TO EMPANGENI FROM STANGER TAXI RANK TURN LEFT TO BALCOMB STREET TURN RIGHT TO GLEDOW MILL TURN LEFT TO R102 NORTH, PROCEED STRAIGHT UNTIL TURN LEFT TO R34 TURN RIGHT TO UNNAMED ROAD AFTER MAXWELL TURN RIGHT TO COMMERCIAL ROAD AND TURN RIGHT INTO EMPANGENI B RANK. DROP OF AND PICK UP PASSENGERS AND RETURN TO STANGER TAXI RANK ON THE SAME ROUTE. 12.20 KZNNRCBC601NS112797 - STANGER TO MTUBATUBA FROM STANGER TAXI RANK LEFT ONTO BALCOMB STREET TURN RIGHT INTO GLEDOW MILL ROAD LEFT INTO R102 RIGHT INTO R74 PROCEED TO JOIN N2 NORTH FREEWAY PASS MTHUNZINI TOLL PLAZA, PROCEED UNTIL TURN RIGHT TO JOIN TO JOIN R618 TURN LEFT TO INYATHI ROAD AND 12.21 TURN RIGHT INTO MTUBATUBA TAXI RANK, DROP OFF AND PICK UP RETURN TO STANGER TAXI RANK ON THE SAME ROUTE KZNNRCBC601NS112828 - STANGER TO ASHVILLE / MADUNDUBE FROM STANGER TAXI RANK TURN LEFT INTO BELCOMB STREET TURN LEFT TO GLEDOW MILL TURN RIGHT INTO KING SHAKA STREET TURN LEFT 12.22 TWO RT4 PASS STANGER KEARSENEY, DROP OFF PASSENGERS PASS KWANYONGO SPAZA SHOP AT MADUNDUBE AND DROP OF PASSENGERS TURN LEFT TO GLENDALE ROAD PASSING NYASENI STORE TO EMKHAMBINI STOP AT MADUNDUBE, DROP OFF AND PICK UP AT RETURN TO STANGER TAXI RANK ON THE SAME ROUTE. KZNNRCBC601NS112890 - STANGER TO SANSOSI FROM STANGER TAXI RANK LEFT TO BALCOMB STREET TURN LEFT TO GLEDOW MILL ROAD, TURN RIGHT TO KING SHAKA ROAD PROCEED ALONG 12.23 DOESBURG ROAD TURN LEFT TO SANSOSI PICK UP AND DROP OFF PASSENGERS AND RETURN TO STANGER TAXI RANK ON THE SAME ROUTE. 12.24 KZNNRCBC601NS112921 - STANGER TO DRIEFONTEIN FROM STANGER TAXING RANK, RIGHT BALCOMBE STREET, TURN LEFT TO CHIEF ALBERT LUTHULI STREET PROCEED PASSING STANGER POLICE STATION, TURN RIGHT TO R102 PROCEED ALONG R102, TURN RIGHT ON COMPENSATION ROAD PROCEED TO DRIEFONTEIN TAXI RANK DROP AND PICK UP PASSENGERS AND RETURN TO STANGER TAXI RANK ON THE SAME ROUTE 12.25 KZNNRCBC601NS112952 - STANGER TO SHEFIELD FROM STANGER TAXI RANK TURN LEFT TO BALCOMB STREET TURN RIGHT TO GLEDOW MILL ROAD PROCEED AND TURN RIGHT TO JOIN R102 ALONG R102 TURN LEFT SALT ROCK ROAD AND CROSSOVER N2 FREEWAY INTO SHEFIELD BEACH ROAD PROCEED SHEFIELD BEACH ROAD DROP OFF PASSENGERS PASSING CBD TO BP GARAGE TO SHEFIELD BEACH DROP OFF AND PICK UP PASSENGERS AND RETURN TO STANGER TAXI RANK ON THE SAME ROUTE KZNNRCBC601NS112983 - STANGER TO GREYTOWN 12.26 RFOM STANGER TAXI RANK TURN LEFT INTO BELCOMB STREET TURN LEFT INTO GLEDOW MILL ROUTE, RIGHT INTO KING SHAKA STREET LEFT INTO R74, PROCEED AND TURN LEFT INTO DURBAN STREET INTO GREYTOWN TAXI RANK DROP OFF AND PICK UP PASSENGERS RETURN TO STANGER TAXI RANK ON THE SAME ROUTE. KZNNRCBC601NS113076 - STANGER TO TETE FROM STANGER TAXI RANK TURN INTO BALCOMB STREET TURN LEFT INTO CHIEF ALBERT LUTHULI PROCEED PASSING STANGER POLICE STATION TURN RIGHT R102 PROCEED TUR4 RIGHT TETE TOWNSHIP DROP OFF AND PICK UP PASSENGER AND RETURN TO STANGER TAXI RANK ON THE 12.27 SAME ROUTE KZNNRCBC601NS113138 - STANGER TO SHOMBELA FROM STANGER TAXI RANK TURN INTO BALCOMB STREET TURN LEFT INTO CHIEF ALBERT STREET PASSING STANGER POLICE STATION TURN INTO 12.28 R102 TURN RIGHT TO ZIHLABATHINI PASSING LLOYD SCHOOL TURN LEFT PROCEED TO SHOMBELA TOWNSHIP DROP OFF AND PICK UP PASSENGER AND RETURN TO STANGER TAXI RANK ON THE SAME ROUTE. KZNNRCBC601NS113169 - STANGER TO NKOBONGO 12.29 FROM STANGER TAXI RANK TURN INTO BALCOMB STREET TURN LEFT INTO CHIEF ALBERT STREET PASSING STANGER POLICE STATION TURN INTO R102 TURN RIGHT INTO CEMETERY ROAD PROCEED TO NKOBONGO TOWNSHIP DROP OFF AND PICK UP PASSENGER AND RETURN TO STQANGER TAXI RANK ON THE SAME ROUTE. KZNNRCBC601NS113200 - STANGER TO SHAKASKRAAL (NKOBONGO) FROM STANGER TAXI RANK TURN INTO BALCOMB STREET TURN LEFT INTO CHIEF ALBERT STREET PASSING STANGER POLICE STATION TURN INTO R102 INTO SHAKASKRAAL CBD TURN RIGHT INTO SCHOOL ROAD PROCEED TO NKOBONGO TOWNSHIP DROP OFF AND PICK UP PASSENGER AND RETURN TO STANGER TAXI RANK ON THE SAME ROUTE. 12.30

		transport Department: Transport Province of KwaZulu-Natal	GAZETTE LGKZNG46-2023-FEB REGION: ALL
12.31	KZNNRCBC601NS113231 - STANGER TO GROUTVILLE FROM STANGER TAXI RANK TURN INTO BALCOMB STREET TURN LEFT INTO CHIEF ALBERT STREET PASSING STANGER POLICE STATIONTURN RIGHT TO JOIN R102 PASSING NONHLEVU HIGH SCHOOL AT GROUTVILLE DROP OFF AND PICK UP PASSENGER AND TURN RIGHT TO D393 AT GROUTVILLE DROP OFF AND PICK UP PASSENGERS AND RETURN TO STANGER TAXI RANK ON THE SAME ROUTE.		
12.32	KZNNRCBC601NS113417 - STANGER TO NYATHIKAZI FROM STANGER TAXI RANK TURN INTO BALCOMB STREET TURN RIGHT GELDOW MILL ROAD, TURN LEFT INTO R102, TURN LEFT TO DARNALL ROAD, TURN LEFT AND PROCEED NYATHIKAZI PROCEED TO NYATHIKAZI DROP OFF AND PICK UP PASSENGER AND RETURN TO STANGER TAXI RANK ON THE SAME ROUTE		
12.33	FROM STANGER	ROAD PASS BP GARAGE PROCEED HLOMENDLIN	TURN RIGHT INTO GLEDOW MILL ROAD, TURN LEFT INTO R102 PROCEED, TURN I TOWNSHIP DROP OF AND PICK UP PASSENGERS AND RETURN TO STANGER TAXI

		transport		GAZETTE		
2		Department:				
4		Transport Province of KwaZulu-Natal		REGION: ALL		
1)	Application Nur	nber: APP0150928	2)	Gazette Number: LGKZNG46-2023-FEB		
3)	Applicant: HSS ID NO. 75061556	GUMEDE	4)	Applicant Address: P.O. BOX 4555 KWADUKUZA STANGER		
5)	Existing Licenc ID NO. NOT APF	e Holder: NOT APPLICABLE PLICABLE	6)	4450 Existing Licence Holder Address: NOT APPLICABLE		
7)	Type of applicat	tion: NEW OPERATING LICENCE	8)	Operating Licence Number: NOTAVAILABLE		
	Vehicle Type: M Region: ILEMBE		10)	1 X 15 (SEATED) + 0 (STANDING)		
11) 12.1	-	- 0191823 - STANGER TO MANGUZI				
	FROM STANGER TAXI RANK AT THE CORNER OF CATO STREET AND BALCOMB STREET, TURN LEFT INTO BALCOMB STREET, TURN RIGHT INTO GLEDOWMILL ROAD, TURN LEFT INTO R102 PASSING MANDINI, GINGINDLOVU AND TURN LEFT INTO R66, TURN RIGHT INTO R102 TO MTUNZINI, PASS MTUNZINI, PASS EMPANGENI USING R102 JOIN N2 TO MTUBATUBA PASS HLUHLUWE, PASS MKHUZE, TURN RIGHT INTO P522/1 PASS JOZINI PROCEED AND TURN RIGHT INTO P55/2 PROCEED TO OPHONDWENI AND DROP OFF PASSENGERS PROCEED AND JOIN R22, PROCEED UNTIL MANGUZI THEN TURN RIGHT INTO MANGUZI TAXI RANK (DROP OFF AND PICK UP PASSENGERS AND BACK TO STANGER TAXI RANK)					
12.2	2 22027Q2202HJ00191826 - STANGER TO BALLITO BAY. FROM STANGER TAXI RANK AT THE CORNER OF CATO AND BALCOMB STREET, TURN LEFT INTO BALCOMB STREET, TURN RIGHT INTO GLEDOWMILL ROAD, TURN RIGHT INTO RIO2 PASS NTSHAWINI, MELLVILLE, GROUTVILLE START PICKING UP AND DROPPING OFF AT ETETE PROCEED TO SHAKASKRAAL RAILWAY STATION (PICK AND DROP) PROCEED AND TURN LEFT INTO SALT ROCK ROAD CROSS N2 FREEWAY PROCEED PASS SIZANI SCHOOL, PASS SHELL GARAGE, PASS SALT ROCK HOTEL, JOIN DOLPHIN CRESCENT ROAD, JOIN OCEAN DRIVE, JOIN DOLPHIN CRESCENT PROCEED AND TURN RIGHT INTO COMPENSATION BEACH BOULEVARD ROAD PROCEED AND TURN INTO TAXI STOP NEXT TO SPAR (DROP OFF AND PICK UP PASSENGERS), RETURN USING COMPENSATION BEACH BOULEVARD ROAD, TURN LEFT TO JOIN HAWKINS ROAD, LEFT INTO BALLITO DRIVE PASS CALTEX GARAGE PROCEED TO A TRAFFIC CIRCLE AND TURN LEFT INTO BALLITO BUSINESS PARK (DROP OFF AND PICK UP PASSENGERS), RETURN TO STANGER TAXI RANK USING BALLITO DRIVE TURN LEFT TO JOIN N2 PROCEED TURN LEFT TO JOIN SALT ROCK ROAD, TURN RIGHT TO JOIN R102 PASS UMHLALI POLICE STATION, PASS STANGER POLICE STATION NEAS STANGER TAXION BEACH ROAD TURN LUFT TO TURN LEFT TO JOIN SALT ROCK ROAD, TURN RIGHT TO JOIN R102 PASS UMHLALI POLICE STATION, OFF AND PICK UP PASSENGERS),					
12.3		0191820 - STANGER TO PIETERMARITZBURG.				
	STREET, TURN AND PROCEED LEFT TO BHAME	RIGHT INTO MAHTMA GHANDI STREET WHICH BECOMES AL WITH R74 PROCEED AND TURN LEFT INTO R33 PROCEED P/	BERT LU ASSING ECOMIN	ET, TURN RIGHT INTO BALCOMB STREET, TURN LEFT INTO CATO ITHULI STREET, JOIN R74, PASS MAPHUMULO, PASS KRANSKOP SEVEN OAK, PASS NEW HANOVER PROCEED WITH R33 AND TURN G CHURCH STREET TURN LEFT TO PIETERMARITZBURG TAXI SAME ROUTE).		
12.4	22027Q2206W10	0191815 - STANGER TO DARNALL				
	GLEDOWMILL R	OAD, TURN LEFT INTO R102 TURN LEFT INTO D159 CROSS F	RAILWAY	EET, TURN LEFT INTO BALCOMB STREET, TURN RIGHT INTO BRIDGE (PICK AND DROP PASSENGERS) PROCEED AND TURN ASSENGERS AT THE CORNER OF NALLAH AND SAMARDEE ROAD		
12.5	22027Q2209QU1	0191818 - STANGER TO MANDENI.				
	ROAD, TURN LE PROCEED AND	FT TO JOIN R102 PROCEED PASSING NEWGEUDELAND, DAF	RNAL, ZI SET OF F	RN LEFT INTO BALCOMB STREET, TURN RIGHT INTO GLEDOWMILL NKWAZI, FORT PEARSON TUGELA, TURN LEFT TO JOIN D258 ROBOTS, PROCEED AND TURN LEFT INTO MANDENI TAXI RANK, NG THE SAME ROUTE.		
12.6	22027Q220HJ00	197122 - STANGER TO BALLITO BAY.				
	FROM STANGER TAXI RANK AT THE CORNER OF CATO AND BALCOMB STREET, TURN LEFT INTO BALCOMB STREET, TURN RIGHT INTO GLEDOWMILL ROAD, TURN RIGHT INTO R102 PASS NTSHAWINI, MELLVILLE, GROUTVILLE START PICKING UP AND DROPPING OFF AT ETTET PROCEED TO SHAKASKRAAL RAILWAY STATION (PICK AND DROP) PROCEED AND TURN LEFT INTO SALT ROCK ROAD CROSS N2 FREEWAY PROCEED PASS SIZANI SCHOOL, PASS SHELL GARAGE, PASS SALT ROCK HOTEL, JOIN DOLPHIN CRESCENT ROAD, JOIN OCEAN DRIVE, JOIN DOLPHIN CRESCENT PROCEED AND TURN RIGHT INTO COMPENSATION BEACH BOULEVARD ROAD PROCEED AND TURN INTO TAXI STOP NEXT TO SPAR (DROP OFF AND PICK UP PASSENGERS), RETURN USING COMPENSATION BEACH ROAD, TURN LEFT TO JOIN HAWKINS ROAD, LEFT INTO BALLITO DRIVE PASS CALTEX GARAGE PROCEED TO A TRAFFIC CIRCLE AND TURN LEFT INTO BALLITO BUSINESS PARK (DROP OFF AND PICK UP PASSENGERS), RETURN TO STANGER TAXI RANK USING BALLITO DRIVE TURN LEFT TO JOIN N2 PROCEED TURN LEFT TO JOIN SALT ROCK ROAD, TURN RIGHT TO JOIN R102 PASS UMHLALI POLICE STATION, PASS STANGER POLICE STATION JOIN ALBERT LUTHULI STREET, TURN RIGHT INTO BALCOMB STREET AND TURN LEFT INTO STANGER TAXI RANK (DROP OFF AND PICK UP PASSENGERS).					
12.7	FROM STANGER			HEF ALBERT STREET PROCEED STANGER PASSING POLICE SHAWINI AREA THEN LEFT AT MAGANGA COTTAGE TO DROP AND		
12.8	FROM STANGER	IS112363 - STANGER TO THEMBENI ONE R TAXI RANK TURN LEFT TO BALCOMB STREET TURN RIGHT HEMBENI ONE (MJOSTY STOP) TO DROP OFF AND PICK UP I		2, TURN LEFT BEFORE PASSING GROUTVILLE HIGH SCHOOL THEN GERS AND RETURN TO STANGER TAXI RANK ON THE SAME		
12.9	KZNNRCBC601NS112394 - STANGER TO GLEDOW MILL FROM STANGER TAXI RANK TURN LEFT TO BALCOMB STREET TURN RIGHT INTO GLEDOW MILL ROAD CROSS R102 THEN PROCEED ALONG GLEDOW MILL ROAD PASSING GLEDOW SUGAR MILL DROP OFF PASSENGERS TO GLEDOW MINI MARKET AND DROP OFF AND PICK UP PASSENGERS PROCED TO GLEDOW MILL MINI MARKET AND DROP OFF AND PICK UP PASSENGERS AND RETURN TO STANGER TAXI RANK IN THE SAME ROUTE.					
12.10	FROM STANGER	IS112425 - STANGER TO BLYTHEDALE BEACH R TAXI RANK TURN LEFT INTO BALCOMB STREET, RIGHT INT LYTHEDALE BEACH TO DROP OFF AND PICK UP PASSENGEI		OW MILL ROAD TURN LEFT INTO R102 TURN RIGHT INTO R74 RETURN TO STANGER TAXI RANK ON THE SAMEROUTE.		
12.11	FROM STANGER	IS112456 - STANGER TO NEWGEELERLAND R TAXI RANK LEFT BALCOMB STREET, TURN RIGHT TO GLED ND DROP OFF AND PICK UP PASSENGERS AND RETURN TO				

ð		transport Department:	GAZETTE LGKZNG46-2023-FEB
R	ANNUAL SUIT	Transport Province of KwaZulu-Natal	REGION: ALL
2.12	FROM STANGE MAHATMA GAN INTO SHAKAVIL	DI ROAD TURN RIGHT INTO CATO STREET ALONG SHA	LEFT INTO GLEDOW MILL RAOD TURN RIGHT INTO KING SHAKA, TURN LEFT INTO KAVILLE, DROP OFF PASSENGER AND PICK UP TURN LEFT TO BAUHINIA RIGHT RIGHT TO MAFAVUKE, RIGHT TO NOBAMBA RIGHT TO MFECANE AND DROP VK ON THE SAME ROUTE.
2.13	FROM STANGE	NS112518 - STANGER TO LINDELANI R TAXI RANK RIGHT INTO BALCOMB STREET LEFT INTO TO LINDELANI ROAD DROP OFF AND PICK UP PASSENO	D GLEDMILL ROAD, TURN RIGHT INTO KING SHAKA PROCEED INTO DOESBURG GERS AND RETURN TO STANGER TAXI RANK ON THE SAME ROUTE.
2.14	FROM STANGE DOESBURGH R		D GLEDOMILL ROAD, TURN RIGHT INTO KING SHAKA ROAD PROCEED ALONG IPUMELELO CLINIC LEFT INTO DORINGKOP DROP AND PICK UP PASSENGERS
2.15	FROM STANGE	NS112580 - STANGER TO CHARLOTEDALE R TAXI RANK, TURN RIGHT INTO GLEDOW MILL ROAD, LINIC PASS ALDENVILLE PRIMARY SCHOOL PASS THE VICK UP AND DROP PASSENGERS AND RETURN TO ST	TURN RIGHT INTO R102 PROCEED ALONG R102,, TURN LEFT AND PASS CHARLOTEDALE RAILWAY STATION, TURN LEFT TO CHARLOTEDALE INFORMAL ANGER TAXI RANK ON THE SAME ROUTE.
2.16	FROM STANGE RIGHT TO R102	PASSING CRANBROOK ROAD PROCEED ALONG CRAN	HEF ALBERT STREET PROCEED PASSING STANGER POLICE STATION, TURN IBOOK ROAD AND PASS ZILUNGISELE PRIOMARY SCHOOL AND MGIGIMBE D DROP PASSENGERS AND RETURN TO STANGER TAXI RANK ON THE SAME
2.17	FROM STANGE		LEFT TO ALBERT LUTHULI STREET JOIN R102 PROCEED AND TURN RIGHT TO AT THE T JUNCTION PASS THE GRAVE YARD AT MELANDA TO DROP OF AND E SAME ROUTE.
2.18	KZNNRCBC6011 FROM STANGEI STRAIGHT UNT FREEWAY, TUR	NS112673 - STANGER TO ETHEMBENI TWO R TAXI RANK TURN LEFT TO BALCOMB TURN, RIGHT T IL YOU JOIN N2 SOUTH FREEWAY PROCEED AND TURI	O GLEDOW MILL ROAD, LEFT TO R102 TURN RIGHT TO JOIN R74 PROCEED N TO THE FIRST LEFT TURN OFF, TURN RIGHT TO D226 AND CROSS OVER N2 B TO ETHEMBENI TWO DROP OFF AND PICK UP PASSENGERS AND RETURN TO
2.19	FROM STANGE		INTO CHIEF ALBERT LUTHULI STREET PROCEED PASSING STANGER POLICE D PASS UNDERNEATH THE BRIDGE PROCEED STRAIGHT TO TINLEY MANOR D STANGER TAXI RANK ON THE SAME ROUTE.
2.20	FROM STANGE		RIGHT TO GLEDOW MILL TURN LEFT TO R102 NORTH, PROCEED STRAIGHT AXWELL TURN RIGHT TO COMMERCIAL ROAD AND TURN RIGHT INTO JRN TO STANGER TAXI RANK ON THE SAME ROUTE.
2.21	FROM STANGE	I FREEWAY PASS MTHUNZINI TOLL PLAZA, PROCEED U	HT INTO GLEDOW MILL ROAD LEFT INTO R102 RIGHT INTO R74 PROCEED TO JNTIL TURN RIGHT TO JOIN TO JOIN R618 TURN LEFT TO INYATHI ROAD AND RETURN TO STANGER TAXI RANK ON THE SAME ROUTE.
2.22	FROM STANGEI INTO R74 PASS TURN LEFT TO	STANGER KEARSENEY, DROP OFF PASSENGERS PAS	N LEFT TO GLEDOW MILL TURN RIGHT INTO KING SHAKA STREET TURN LEFT SS KWANYONGO SPAZA SHOP AT MADUNDUBE AND DROP OF PASSENGERS AMBINI STOP AT MADUNDUBE, DROP OFF AND PICK UP AT RETURN TO
2.23	FROM STANGE		O GLEDOW MILL ROAD, TURN RIGHT TO KING SHAKA ROAD PROCEED ALONG ASSENGERS AND RETURN TO STANGER TAXI RANK ON THE SAME ROUTE.
2.24	FROM STANGER STATION, TURN	NS112921 - STANGER TO DRIEFONTEIN R TAXI RANK, RIGHT BALCOMBE STREET, TURN LEFT I RIGHT TO R102 PROCEED ALONG R102, TURN RIGHT NGERS AND RETURN TO STANGER TAXI RANK ON THI	TO CHIEF ALBERT LUTHULI STREET PROCEED PASSING STANGER POLICE ON COMPENSATION ROAD PROCEED TO DRIEFONTEIN TAXI RANK DROP AND E SAME ROUTE.
2.25	FROM STANGE	JRN LEFT SALT ROCK ROAD AND CROSSOVER N2 FRE ERS PASSING CBD TO BP GARAGE TO SHEFIELD BEAC	RIGHT TO GLEDOW MILL ROAD PROCEED AND TURN RIGHT TO JOIN R102 EWAY INTO SHEFIELD BEACH ROAD PROCEED SHEFIELD BEACH ROAD DROP H DROP OFF AND PICK UP PASSENGERS AND RETURN TO STANGER TAXI RANK
2.26	FROM STANGEI R74, PROCEED		N LEFT INTO GLEDOW MILL ROUTE, RIGHT INTO KING SHAKA STREET LEFT INTO DWN TAXI RANK DROP OFF AND PICK UP PASSENGERS RETURN TO STANGER
2.27	FROM STANGE		T INTO CHIEF ALBERT LUTHULI PROCEED PASSING STANGER POLICE STATION AND PICK UP PASSENGER AND RETURN TO STANGER TAXI RANK ON THE
2.28	KZNNRCBC6011 FROM STANGEI R102 TURN RIG	NS113138 - STANGER TO SHOMBELA R TAXI RANK TURN INTO BALCOMB STREET TURN LEF HT TO ZIHLABATHINI PASSING LLOYD SCHOOL TURN I O STANGER TAXI RANK ON THE SAME ROUTE.	T INTO CHIEF ALBERT STREET PASSING STANGER POLICE STATION TURN INTO LEFT PROCEED TO SHOMBELA TOWNSHIP DROP OFF AND PICK UP PASSENGER
2.29	KZNNRCBC6011 FROM STANGEI R102 TURN RIG	NS113169 - STANGER TO NKOBONGO R TAXI RANK TURN INTO BALCOMB STREET TURN LEF	T INTO CHIEF ALBERT STREET PASSING STANGER POLICE STATION TURN INTO TOWNSHIP DROP OFF AND PICK UP PASSENGER AND RETURN TO STQANGER
2.30	KZNNRCBC6011 FROM STANGE	NS113200 - STANGER TO SHAKASKRAAL (NKOBONGO) R TAXI RANK TURN INTO BALCOMB STREET TURN LEF	T INTO CHIEF ALBERT STREET PASSING STANGER POLICE STATION TURN INTO DCEED TO NKOBONGO TOWNSHIP DROP OFF AND PICK UP PASSENGER AND

		transport Department: Transport Province of KwaZulu-Nata		GAZETTE LGKZNG46-2023-FEB REGION: ALL
12.31	FROM STANGER TO JOIN R102 PA	ASSING NONHLEVU HIGH SCHOOL AT	REET TURN LEFT INTO CHIEF ALBERT STREET PAS GROUTVILLE DROP OFF AND PICK UP PASSENGEI TO STANGER TAXI RANK ON THE SAME ROUTE.	
12.32	FROM STANGER	PROCEED NYATHIKAZI PROCEED TO	REET TURN RIGHT GELDOW MILL ROAD, TURN LEF) NYATHIKAZI DROP OFF AND PICK UP PASSENGER	
12.33	KZNNRCBC601N	S113479 - STANGER TO HLOMENDLIN	ΝΙ.	

FROM STANGER TAXI RANK TURN LEFT INTO BALCOMB STREET TURN RIGHT INTO GLEDOW MILL ROAD, TURN LEFT INTO R102 PROCEED, TURN LEFT BDWOOD ROAD PASS BP GARAGE PROCEED HLOMENDLINI TOWNSHIP DROP OF AND PICK UP PASSENGERS AND RETURN TO STANGER TAXI RANK ON THE SAME ROUTE.

×.		4			
2		transport		GAZETTE	
2		Department: Transport		LGKZNG46-2023-FEB	
		Province of KwaZulu-Natal		REGION: ALL	
1)	Application Num	per: APP0150929	2)	Gazette Number: LGKZNG46-2023-FEB	
3)	Applicant: HSS G ID NO. 750615568 Association: STA		4)	Applicant Address: P.O. BOX 4555 KWADUKUZA	
				STANGER	
5)	Existing Licence	Holder: NOT APPLICABLE	6)	4450 Existing Licence Holder Address:	
,	ID NO. NOT APPL		0)	NOT APPLICABLE	
7)	Type of application	on: NEW OPERATING LICENCE	0)	Operating Licence Number: NOTAVAILABLE	
7) 9)	Vehicle Type: MI		8) 10)	1 X 15 (SEATED) + 0 (STANDING)	
11)	Region: ILEMBE		10,		
12.1		191823 - STANGER TO MANGUZI			
	FROM STANGER TAXI RANK AT THE CORNER OF CATO STREET AND BALCOMB STREET, TURN LEFT INTO BALCOMB STREET, TURN RIGHT INTO GLEDOWMILL ROAD, TURN LEFT INTO R102 PASSING MANDINI, GINGINDLOVU AND TURN LEFT INTO R66, TURN RIGHT INTO R102 TO MTHUNZINI, PASS MTUNZINI, PASS EMPANGENI USING R102 JOIN N2 TO MTUBATUBA PASS HLUHLUWE, PASS MKHUZE, TURN RIGHT INTO P52/1 PASS JOZINI PROCEED AND TURN RIGHT INTO P55/2 PROCEED TO OPHONDWENI AND DROP OFF PASSENGERS PROCEED AND JOIN R22, PROCEED UNTIL MANGUZI THEN TURN RIGHT INTO MANGUZI TAXI RANK (DROP OFF AND PICK UP PASSENGERS AND BACK TO STANGER TAXI RANK)				
12.2					
12.3		91820 - STANGER TO PIETERMARITZBURG.			
	STREET, TURN R AND PROCEED W LEFT TO BHAMBA	GHT INTO MAHTMA GHANDI STREET WHICH BECOMES AL ITH R74 PROCEED AND TURN LEFT INTO R33 PROCEED P.	BERT LU ASSING ECOMIN	ET, TURN RIGHT INTO BALCOMB STREET, TURN LEFT INTO CATO JTHULI STREET, JOIN R74, PASS MAPHUMULO, PASS KRANSKOP SEVEN OAK, PASS NEW HANOVER PROCEED WITH R33 AND TURN IG CHURCH STREET TURN LEFT TO PIETERMARITZBURG TAXI SAME ROUTE).	
12.4	22027Q2206W100	191815 - STANGER TO DARNALL			
	GLEDOWMILL RO	AD, TURN LEFT INTO R102 TURN LEFT INTO D159 CROSS F	RAILWAY	REET, TURN LEFT INTO BALCOMB STREET, TURN RIGHT INTO Y BRIDGE (PICK AND DROP PASSENGERS) PROCEED AND TURN PASSENGERS AT THE CORNER OF NALLAH AND SAMARDEE ROAD	
12.5	22027Q2209QU10	191818 - STANGER TO MANDENI.			
	ROAD, TURN LEF PROCEED AND T	T TO JOIN R102 PROCEED PASSING NEWGEUDELAND, DA	RNAL, ZI	RN LEFT INTO BALCOMB STREET, TURN RIGHT INTO GLEDOWMILL INKWAZI, FORT PEARSON TUGELA, TURN LEFT TO JOIN D258 ROBOTS, PROCEED AND TURN LEFT INTO MANDENI TAXI RANK, NG THE SAME ROUTE.	
12.6	22027Q220HJ0019	7122 - STANGER TO BALLITO BAY.			
	FROM STANGER TAXI RANK AT THE CORNER OF CATO AND BALCOMB STREET, TURN LEFT INTO BALCOMB STREET, TURN RIGHT INTO GLEDOWMILL ROAD, TURN RIGHT INTO R102 PASS NTSHAWINI, MELLVILLE, GROUTVILLE START PICKING UP AND DROPPING OFF AT ETETE PROCEED TO SHAKASKRAAL RAILWAY STATION (PICK AND DROP) PROCEED AND TURN LEFT INTO SALT ROCK ROAD CROSS N2 FREEWAY PROCEED PASS SIZANI SCHOOL, PASS SHELL GARAGE, PASS SALT ROCK HOTEL, JOIN DOLPHIN CRESCENT ROAD, JOIN OCEAN DRIVE, JOIN DOLPHIN CRESCENT PROCEED AND TURN RIGHT INTO COMPENSATION BEACH BOULEVARD ROAD PROCEED AND TURN INTO TAXI STOP NEXT TO SPAR (DROP OFF AND PICK UP PASSENGERS), RETURN USING COMPENSATION BEACH ROAD, TURN LEFT TO JOIN HAWKINS ROAD, LEFT INTO BALLITO DRIVE PASS CALTEX GARAGE PROCEED TO A TRAFFIC CIRCLE AND TURN LEFT ITO BUSINESS PARK (DROP OFF AND PICK UP PASSENGERS) RETURN TO STANGER TAXI RANK USING BALLITO DRIVE TURN LEFT TO JOIN N2 PROCEED TURN LEFT TO JOIN SALT ROCK ROAD, TURN RIGHT TO JOIN R102 PASS UMHILALI POLICE STATION, PASS STANGER POLICE STATION JOIN ALBERT LUTHULI STREET, TURN RIGHT INTO BALCOMB STREET AND TURN LEFT INTO STANGER TAXI RANK (DROP OFF AND PICK UP PASSENGERS).				
12.7	FROM STANGER STATION JOIN R1	112332 - STANGER TO NTSHAWINI TAXI RANK TURN RIGHT TO BALCOMB STREET TURN LEFT 20 TURN RIGHT AT GLEDOW CROSSING AND TURN RIGHT & AND RETURN TO STANGER TAXI RANK ON THE SAME.	INTO C INTO N	HIEF ALBERT STREET PROCEED STANGER PASSING POLICE TSHAWINI AREA THEN LEFT AT MAGANGA COTTAGE TO DROP AND	
12.8	FROM STANGER			2, TURN LEFT BEFORE PASSING GROUTVILLE HIGH SCHOOL THEN GERS AND RETURN TO STANGER TAXI RANK ON THE SAME	
12.9	KONE. KZNNRCBC601NS112394 - STANGER TO GLEDOW MILL FROM STANGER TAXI RANK TURN LEFT TO BALCOMB STREET TURN RIGHT INTO GLEDOW MILL ROAD CROSS R102 THEN PROCEED ALONG GLEDOW MILL ROAD PASSING GLEDOW SUGAR MILL DROP OFF PASSENGERS TO GLEDOW MINI MARKET AND DROP OFF AND PICK UP PASSENGERS PROCEED TO GLEDOW MILL MINI MARKET AND DROP OFF AND PICK UP PASSENGERS AND RETURN TO STANGER TAXI RANK IN THE SAME ROUTE.				
12.10	FROM STANGER	112425 - STANGER TO BLYTHEDALE BEACH FAXI RANK TURN LEFT INTO BALCOMB STREET, RIGHT INT THEDALE BEACH TO DROP OFF AND PICK UP PASSENGE		OOW MILL ROAD TURN LEFT INTO R102 TURN RIGHT INTO R74 RETURN TO STANGER TAXI RANK ON THE SAMEROUTE.	
12.11	FROM STANGER	112456 - STANGER TO NEWGEELERLAND FAXI RANK LEFT BALCOMB STREET, TURN RIGHT TO GLEI D DROP OFF AND PICK UP PASSENGERS AND RETURN TC			

transport GAZETTE Department: LGKZNG46-2023-FEB Transport **REGION: ALL** Province of KwaZulu-Natal KZNNRCBC601NS112487 - STANGER TO SHAKAVILLE FROM STANGER TAXI RANK TURN LEFT TO BALCOMB STREET TURN LEFT INTO GLEDOW MILL RAOD TURN RIGHT INTO KING SHAKA, TURN LEFT INTO 12.12 MAHATMA GANDI ROAD TURN RIGHT INTO CATO STREET ALONG SHAKAVILLE, DROP OFF PASSENGER AND PICK UP TURN LEFT TO BAUHUAI RIGHT INTO SHAKAVILLE STREET LEFT TO SCHOOL STREET LEFT TO MDIMA RIGHT TO MAFAVUKE, RIGHT TO NOBAMBA RIGHT TO MFECANE AND DROP OFF AND PICK UP PASSENGERS AND RETURN TO STANGER TAXI RANK ON THE SAME ROUTE. 12.13 KZNNRCBC601NS112518 - STANGER TO LINDELANI ROM STANGER TAXING STANGEN TO EINDEAN BULCOMB STREET LEFT INTO GLEDMILL ROAD, TURN RIGHT INTO KING SHAKA PROCEED INTO DOESBURG ROAD, LEFT INTO LINDELANI ROAD DROP OFF AND PICK UP PASSENGERS AND RETURN TO STANGER TAXI RANK ON THE SAME ROUTE. 12.14 KZNNRCBC601NS112549 - STANGER TO DORINGKOP AZMINGGEOUNI 12349 - STANGER TO DURINGKOF FROM STANGER TAXI RANK RIGHT INTO BALCOMB STREET LEFT INTO GLEDOMILL ROAD, TURN RIGHT INTO KING SHAKA ROAD PROCEED ALONG DOESBURGH ROAD, TURN LEFT TO P10 PASS SHAKAMBULA PASS EMPUMELELO CLINIC LEFT INTO DORINGKOP DROP AND PICK UP PASSENGERS AND RETURN ON TO STANGER TAXI RANK ON THE SAME ROUTE. KZNNRCBC601NS112580 - STANGER TO CHARLOTEDALE FROM STANGER TAXI RANK, TURN RIGHT INTO GLEDOW MILL ROAD, TURN RIGHT INTO R102 PROCEED ALONG R102,, TURN LEFT AND PASS GROUTVILLE CLINIC PASS ALDENVILLE PRIMARY SCHOOL PASS THE CHARLOTEDALE RAILWAY STATION, TURN LEFT TO CHARLOTEDALE INFORMAL SETTELMENT, PICK UP AND DROP PASSENGERS AND RETURN TO STANGER TAXI RANK ON THE SAME ROUTE. 12.15 KZNNRCBC601NS112611 - STANGER TO CRANBROOK FROM STANGER TAXI RANK RIGHT TO BALCOMB STREET LEFT TO CHIEF ALBERT STREET PROCEED PASSING STANGER POLICE STATION, TURN RIGHT TO R102 PASSING CRANBROOK ROAD PROCEED ALONG CRANBOOK ROAD AND PASS ZILUNGISELE PRIOMARY SCHOOL AND MGIGIMBE 12.16 PRIMARY SCHOOL BOTH ON THE LEFT AND AT CRANBROOK PICK AND DROP PASSENGERS AND RETURN TO STANGER TAXI RANK ON THE SAME ROUTE. 12.17 KZNNRCBC601NS112642 - STANGER TO GROUTVILLE REMINDEDGE TABLE FOR THE AND THE OFFECT OF DETAILS AND LEFT TO ALBERT LUTHULI STREET JOIN R102 PROCEED AND TURN RIGHT TO NOKUKHANYA LUTHULI STREET PASS LUTHULI MUSEUM, TURN LEFT AT THE T JUNCTION PASS THE GRAVE YARD AT MELANDA TO DROP OF AND PICK UP PASSENGERS AND RETURN TO STANGER TAXI RANK ON THE SAME ROUTE. KZNNRCBC601NS112673 - STANGER TO ETHEMBENI TWO FROM STANGER TAXI RANK TURN LEFT TO BALCOMB TURN, RIGHT TO GLEDOW MILL ROAD, LEFT TO R102 TURN RIGHT TO JOIN R74 PROCEED STRAIGHT UNTIL YOU JOIN N2 SOUTH FREEWAY PROCEED AND TURN TO THE FIRST LEFT TURN OFF, TURN RIGHT TO D226 AND CROSS OVER N2 FREEWAY, TURN TO THE FIRST RIGHT PALL LAND PASSING B&B TO ETHEMBENI TWO DROP OFF AND PICK UP PASSENGERS AND RETURN TO STANGER TAXI RANK ON THE SAME ROUTE 12.18 KZNNRCBC601NS112704 - STANGER TO TINLEY MANOR 12.19 REINFOLOGIER TAXING FOR THE TINTO BALCOMB STREET TURN LEFT INTO CHIEF ALBERT LUTHULI STREET PROCEED PASSING STANGER POLICE STATION TURN RIGHT TO JOIN R102 TURN LEFT TINLEY MANOR ROAD PASS UNDERNEATH THE BRIDGE PROCEED STRAIGHT TO TINLEY MANOR PICK UP AND DROP OFF AND PICK UP PASSENGERS AND RETURN TO STANGER TAXI RANK ON THE SAME ROUTE. KZNNRCBC601NS112735 - STANGER TO EMPANGENI FROM STANGER TAXI RANK TURN LEFT TO BALCOMB STREET TURN RIGHT TO GLEDOW MILL TURN LEFT TO R102 NORTH, PROCEED STRAIGHT UNTIL TURN LEFT TO R34 TURN RIGHT TO UNNAMED ROAD AFTER MAXWELL TURN RIGHT TO COMMERCIAL ROAD AND TURN RIGHT INTO EMPANGENI B RANK. DROP OF AND PICK UP PASSENGERS AND RETURN TO STANGER TAXI RANK ON THE SAME ROUTE. 12.20 KZNNRCBC601NS112797 - STANGER TO MTUBATUBA FROM STANGER TAXI RANK LEFT ONTO BALCOMB STREET TURN RIGHT INTO GLEDOW MILL ROAD LEFT INTO R102 RIGHT INTO R74 PROCEED TO JOIN N2 NORTH FREEWAY PASS MTHUNZINI TOLL PLAZA, PROCEED UNTIL TURN RIGHT TO JOIN TO JOIN R618 TURN LEFT TO INYATHI ROAD AND 12.21 TURN RIGHT INTO MTUBATUBA TAXI RANK, DROP OFF AND PICK UP RETURN TO STANGER TAXI RANK ON THE SAME ROUTE KZNNRCBC601NS112828 - STANGER TO ASHVILLE / MADUNDUBE FROM STANGER TAXI RANK TURN LEFT INTO BELCOMB STREET TURN LEFT TO GLEDOW MILL TURN RIGHT INTO KING SHAKA STREET TURN LEFT 12.22 TWO RT4 PASS STANGER KEARSENEY, DROP OFF PASSENGERS PASS KWANYONGO SPAZA SHOP AT MADUNDUBE AND DROP OF PASSENGERS TURN LEFT TO GLENDALE ROAD PASSING NYASENI STORE TO EMKHAMBINI STOP AT MADUNDUBE, DROP OFF AND PICK UP AT RETURN TO STANGER TAXI RANK ON THE SAME ROUTE. KZNNRCBC601NS112890 - STANGER TO SANSOSI FROM STANGER TAXI RANK LEFT TO BALCOMB STREET TURN LEFT TO GLEDOW MILL ROAD, TURN RIGHT TO KING SHAKA ROAD PROCEED ALONG DOESBURG ROAD TURN LEFT TO SANSOSI PICK UP AND DROP OFF PASSENGERS AND RETURN TO STANGER TAXI RANK ON THE SAME ROUTE. 12.23 KZNNRCBC601NS112921 - STANGER TO DRIEFONTEIN FROM STANGER TAXI RANK, RIGHT BALCOMBE STREET, TURN LEFT TO CHIEF ALBERT LUTHULI STREET PROCEED PASSING STANGER POLICE STATION, TURN RIGHT TO R102 PROCEED ALONG R102, TURN RIGHT ON COMPENSATION ROAD PROCEED TO DRIEFONTEIN TAXI RANK DROP AND PICK UP PASSENGERS AND RETURN TO STANGER TAXI RANK ON THE SAME ROUTE. 12.24 12.25 KZNNRCBC601NS112952 - STANGER TO SHEFIELD FROM STANGER TAXI RANK TURN LEFT TO BALCOMB STREET TURN RIGHT TO GLEDOW MILL ROAD PROCEED AND TURN RIGHT TO JOIN R102 ALONG R102 TURN LEFT SALT ROCK ROAD AND CROSSOVER N2 FREEWAY INTO SHEFIELD BEACH ROAD PROCEED SHEFIELD BEACH ROAD DROP OFF PASSENGERS PASSING CBD TO BP GARAGE TO SHEFIELD BEACH DROP OFF AND PICK UP PASSENGERS AND RETURN TO STANGER TAXI RANK ON THE SAME ROUTE KZNNRCBC601NS112983 - STANGER TO GREYTOWN 12.26 RFOM STANGER TAXI RANK TURN LEFT INTO BELCOMB STREET TURN LEFT INTO GLEDOW MILL ROUTE, RIGHT INTO KING SHAKA STREET LEFT INTO R74, PROCEED AND TURN LEFT INTO DURBAN STREET INTO GREYTOWN TAXI RANK DROP OFF AND PICK UP PASSENGERS RETURN TO STANGER TAXI RANK ON THE SAME ROUTE. KZNNRCBC601NS113076 - STANGER TO TETE FROM STANGER TAXI RANK TURN INTO BALCOMB STREET TURN LEFT INTO CHIEF ALBERT LUTHULI PROCEED PASSING STANGER POLICE STATION TURN RIGHT R102 PROCEED TUR4 RIGHT TETE TOWNSHIP DROP OFF AND PICK UP PASSENGER AND RETURN TO STANGER TAXI RANK ON THE 12.27 SAME ROUTE KZNNRCBC601NS113138 - STANGER TO SHOMBELA FROM STANGER TAXI RANK TURN INTO BALCOMB STREET TURN LEFT INTO CHIEF ALBERT STREET PASSING STANGER POLICE STATION TURN INTO 12.28 R102 TURN RIGHT TO ZIHLABATHINI PASSING LLOYD SCHOOL TURN LEFT PROCEED TO SHOMBELA TOWNSHIP DROP OFF AND PICK UP PASSENGER AND RETURN TO STANGER TAXI RANK ON THE SAME ROUTE. KZNNRCBC601NS113169 - STANGER TO NKOBONGO 12.29 FROM STANGER TAXI RANK TURN INTO BALCOMB STREET TURN LEFT INTO CHIEF ALBERT STREET PASSING STANGER POLICE STATION TURN INTO R102 TURN RIGHT INTO CEMETERY ROAD PROCEED TO NKOBONGO TOWNSHIP DROP OFF AND PICK UP PASSENGER AND RETURN TO STQANGER TAXI RANK ON THE SAME ROUTE. KZNNRCBC601NS113200 - STANGER TO SHAKASKRAAL (NKOBONGO) FROM STANGER TAXI RANK TURN INTO BALCOMB STREET TURN LEFT INTO CHIEF ALBERT STREET PASSING STANGER POLICE STATION TURN INTO R102 INTO SHAKASKRAAL CBD TURN RIGHT INTO SCHOOL ROAD PROCEED TO NKOBONGO TOWNSHIP DROP OFF AND PICK UP PASSENGER AND RETURN TO STANGER TAXI RANK ON THE SAME ROUTE. 12.30

		transport Department: Transport Province of KwaZulu-Natal	GAZETTE LGKZNG46-2023-FEB REGION: ALL
12.31	FROM STANGER TO JOIN R102 PA		RN LEFT INTO CHIEF ALBERT STREET PASSING STANGER POLICE STATIONTURN RIGHT ILLE DROP OFF AND PICK UP PASSENGER AND TURN RIGHT TO D393 AT GROUTVILLE SER TAXI RANK ON THE SAME ROUTE.
12.32	FROM STANGER	PROCEED NYATHIKAZI PROCEED TO NYATHIK	RN RIGHT GELDOW MILL ROAD, TURN LEFT INTO R102, TURN LEFT TO DARNALL ROAD, AZI DROP OFF AND PICK UP PASSENGER AND RETURN TO STANGER TAXI RANK ON
12.33	FROM STANGER	ROAD PASS BP GARAGE PROCEED HLOMENDL	T TURN RIGHT INTO GLEDOW MILL ROAD, TURN LEFT INTO R102 PROCEED, TURN INI TOWNSHIP DROP OF AND PICK UP PASSENGERS AND RETURN TO STANGER TAXI

J.		transport Department:		GAZETTE LGKZNG46-2023-FEB
4		Transport Province of KwaZulu-Natal		REGION: ALL
1)	Application Nun	nber: APP0150954	2)	Gazette Number: LGKZNG46-2023-FEB
	Applicant: SE M ID NO. 81110254 Association: W/		4)	Applicant Address: P.O.BOX 10037 MABHEKAZI LADYSMITH 3370
	Existing Licence ID NO. NOT APP	e Holder: NOT APPLICABLE LICABLE	6)	Existing Licence Holder Address: NOT APPLICABLE
7)	Type of applicat	ion: NEW OPERATING LICENCE	8)	Operating Licence Number: NOTAVAILABLE
- /	Vehicle Type: M		10)	1 X 15 (SEATED) + 0 (STANDING)
11)	Region: UTHUK	ELA		
12.1	2202DH2202DH0	0055740 - UITVAL TO LADYSMITH		
	LEFT TO HELPM BACK TO HELPM	EKAAR ROAD , SGWEJE SECONDARY SCHOOL, E IEKAAR ROAD TO EKUVUKENI TO WAAIHOEK NO	BACK TO HELPMEK	NRD DOUGLAS, MAHWENI HIGH SCHOOL, EZIHLABATHINI, TURN AAR ROAD TURN LEFT TO SOMSHOEK VAALKOP, SPANDIKRONI, K, BACK TO HELMEKAAR ROAD , JOIN N11, STRAIGHT TO FF), BACK LYLLE STREET TO ILLING ROAD TAXI RANK AND
	SGWEJE SECON EKUNUKENI, TO	IDARY SCHOOL BACK TO HELPMEKAAR ROAD, T WAAIHOEK NOQHAZA, FITTY PARK, BACK TO HE	URN LEFT TO SOM	GH SCHOOL, EZIHLABATHINI, TURN LEFT TO HELPMEKAAR ROAD, SHOEK, SPANDITHON, BACK TO HELPMEKAAR ROAD, TO STEDVILLE (DROP OFF), STRAIGHT TO CRAWSHAW STREET TO STREET TO ILLINGS ROAD TACXI RANK AND RETURN.
12.2	2202DH2202DH0	0055744 - WAAIHOEK TO LADYSMITH		
		K NOQHAZA, TO HELPMEKAAR ROAD N11, CRAW TO ILLING ROAD TAXI RANK AND RETURN ALON(EET, TURN TO PLAZA TAXI RANK (DROP OFF ONLY), BACK TO E.
	STREET INTO C TURN RIGHT TO	F.C.C, BACK TO HYDE STREET AND FAIRDOUGH	STREET , LEFT TO RA STREET AND CR	AD, TURN LEFT TO FAIRDOUGH STREET, TURN RIGHT TO HYDE EGERTON STREET, RIGHT DIAMANA STREET, CONVENT STREET (OSS MURCHISON TO PORT ROAD, LEFT TO BATTERY STREET, TO 'E. (ONLY DROP OFF).
12.3	2207DB2202DH1	0055741 - EKUVUKENI TO LADYSMITH		
				, STRAIGHT TO CRAWSHAW STREET TO LYLLE STREET, TURN T TAXI RANK AND RETURN ALONG THE SAME ROUTE.

		transport Department: Transport Province of KwaZulu-Natal		GAZETTE LGKZNG46-2023-FEB REGION: ALL
1)	Application Nun	1ber: APP0150956	2)	Gazette Number: LGKZNG46-2023-FEB
3)	Applicant: M MV ID NO. 85021156 Association: WA		4)	Applicant Address: MABHEKAZI AREA LADYSMITH 3370
5)	Existing Licence ID NO. NOT APP	e Holder: NOT APPLICABLE LICABLE	6)	Existing Licence Holder Address: NOT APPLICABLE
7)	Type of applicat	ion: NEW OPERATING LICENCE	8)	Operating Licence Number: NOTAVAILABLE
9)	Vehicle Type: M	INIBUS	10)	1 X 15 (SEATED) + 0 (STANDING)
11)	Region: UTHUK	ELA		
12.1	FROM UITVAL T/ LEFT TO HELPM BACK TO HELPM CRAWSHAW STI RETURN. ALTERNATIVE: F SGWEJE SECON EKUNUKENI, TO	EKAAR ROAD, SGWEJE SECONDARY SCHOOL, BACK TO IEKAAR ROAD TO EKUVUKENI TO WAAIHOEK NOQHAZA, REET, TO LYLLE STREET TURN LEFT TO PLAZA TAXI RAN ROM UITVAL TAXI RANK, ESAMBANENI P361, DOUGLAS I IDARY SCHOOL BACK TO HELPMEKAAR ROAD, TURN LEI) HELPMEK FITTY PAR IK (DROP O MAWENI HI FT TO SOM AAR ROAD,	ORD DOUGLAS, MAHWENI HIGH SCHOOL, EZIHLABATHINI, TURN AAR ROAD TURN LEFT TO SOMSHOEK VAALKOP, SPANDIKRONI, K, BACK TO HELMEKAAR ROAD , JOIN N11, STRAIGHT TO FF), BACK LYLLE STREET TO ILLING ROAD TAXI RANK AND GH SCHOOL , EZIHLABATHINI, TURN LEFT TO HELPMEKAAR ROAD, SHOEK, SPANDITHON, BACK TO HELPMEKAAR ROAD, TO STEDVILLE (DROP OFF), STRAIGHT TO CRAWSHAW STREET TO STREET TO ILLINGS ROAD TACXI RANK AND RETURN.
12.2	FROM WAAIHOE LYLLE STREET, ALTERNATIVE :F STREET INTO C. TURN RIGHT TO	TO ILLING ROAD TAXI RANK AND RETURN ALONG THE S ROM WAAIHOEK NOQHAZA, TO HELPMEKAAR, TO SHEP F.C.C, BACK TO HYDE STREET AND FAIRDOUGH STREE'	AME ROUTI STONE ROAT , LEFT TO EET AND CF	AD, TURN LEFT TO FAIRDOUGH STREET, TURN RIGHT TO HYDE EGERTON STREET, RIGHT DIAMANA STREET, CONVENT STREET XOSS MURCHISON TO PORT ROAD, LEFT TO BATTERY STREET, TO
12.3	FROM EKUVUKE			STRAIGHT TO CRAWSHAW STREET TOLYLLE STREET, TURN LEFT ET TO ILLING STREET TAXI RANK AND RETURN ALONG THE SAME

	transport Department: Transport Province of KwaZulu-Natal		GAZETTE LGKZNG46-2023-FEB REGION: ALL		
1)	Application Number: APP0150958	2)	Gazette Number: LGKZNG46-2023-FEB		
3)	Applicant: SE MGAGA ID NO. 8111025438083 Association: WAAIHOEK TAXI ASSOCIATION	4)	Applicant Address: P.O. BOX 10037 MABHEKAZI LADYSMITH 3370		
5)	Existing Licence Holder: NOT APPLICABLE ID NO. NOT APPLICABLE	6)	Existing Licence Holder Address: NOT APPLICABLE		
7)	Type of application: NEW OPERATING LICENCE	8)	Operating Licence Number: NOTAVAILABLE		
9)	Vehicle Type: MINIBUS	10)	1 X 15 (SEATED) + 0 (STANDING)		
11)	Region: UTHUKELA				
12.1	Image: 2202DH2202DH00055740 - UITVAL TO LADYSMITH FROM UITVAL TAXI RANK, ESAMBENENI, P361 KWAHLATHINI 1&2, THOLENI, SLANFORD DOUGLAS, MAHWENI HIGH SCHOOL, EZIHLABATHINI, TURN LEFT TO HELPMEKAAR ROAD , SGWEJE SECONDARY SCHOOL, BACK TO HELPMEKAAR ROAD TURN LEFT TO SOMSHOEK VAALKOP, SPANDIKRONI, BACK TO HELPMEKAAR ROAD TO EKUVUKENI TO WAAIHOEK NOQHAZA, FITTY PARK, BACK TO HELMEKAAR ROAD , JOIN N11, STRAIGHT TO CRAWSHAW STREET, TO LYLLE STREET TURN LEFT TO PLAZA TAXI RANK (DROP OFF), BACK LYLLE STREET TO ILLING ROAD TAXI RANK AND RETURN. ALTERNATIVE: FROM UITVAL TAXI RANK, ESAMBANENI P361, DOUGLAS MAWENI HIGH SCHOOL , EZIHLABATHINI, TURN LEFT TO HELPMEKAAR ROAD, TO				
12.2	EKUNUKENI, TO WAAIHOEK NOQHAZA, FITTY PARK, BACK TO HELPME LYLLE STREET AND TURN TO PLAZA TAXI RANK (DROP OFF ONLY) BA 2202DH2202DH00055744 - WAAIHOEK TO LADYSMITH				
	FROM WAAIHOEK NOQHAZA, TO HELPMEKAAR ROAD N11, CRAWSHAW, LYLLE STREET, TURN TO PLAZA TAXI RANK (DROP OFF ONLY), BACK TO LYLLE STREET, TO ILLING ROAD TAXI RANK AND RETURN ALONG THE SAME ROUTE. ALTERNATIVE :FROM WAAIHOEK NOQHAZA, TO HELPMEKAAR, TO SHEPSTONE ROAD, TURN LEFT TO FAIRDOUGH STREET, TURN RIGHT TO HYDE STREET INTO C.F.C.C, BACK TO HYDE STREET AND FAIRDOUGH STREET, LEFT TO EGERTON STREET, RIGHT DIAMANA STREET, CONVENT STREET TURN RIGHT TO ALEXANDRA STREET AND FAIRDOUGH STREET, TO HYDE STREET, TURN STREET, TO ALEXANDRA STREET AND FAIRDOUGH STREET, TO CONVENT STREET TURN STREET, TO HYDE STREET, TURN STREET, TO ALEXANDRA STREET AND CROSS MURCHISON TO PORT ROAD, LEFT TO BATTERY STREET, TO HOSPITAL BACK TO ILLING ROAD TAXI RANK AND RETURN ALONG THE SAME ROUTE. (ONLY DROP OFF).				
12.3	2207DB2202DH10055741 - EKUVUKENI TO LADYSMITH FROM EKUVUKENI, TO WAAIHOEK, NOQHAZA, FITTY PARK TO HELPM LEFT TO PLAZA RANK (DROP OFF), AND BACK TO LYLLE STREET, TO I				

		transport Department: Transport Province of KwaZulu-Natal		GAZETTE LGKZNG46-2023-FEB REGION: ALL	
1)	Application Nun	nber: APP0150964	2)	Gazette Number: LGKZNG46-2023-FEB	
3)	Applicant: LM N ID NO. 88052359 Association: PC		4)	Applicant Address: P.O BOX 2011 POMEROY 3020	
5)	Existing Licence ID NO. NOT APP	e Holder: NOT APPLICABLE PLICABLE	6)	Existing Licence Holder Address: NOT APPLICABLE	
7)	Type of applicat	tion: NEW OPERATING LICENCE	8)	Operating Licence Number: NOTAVAILABLE	
9)	Vehicle Type: M	INIBUS	10)	1 X 15 (SEATED) + 0 (STANDING)	
11)	Region: UMZINY	/ATHI			
12.1	1 2001BC2001BC00053078 - POMEROY TO TUGELA FERRY.				
	FROM POMERO	Y TAXI (SHEPSTONE STREET) TURN LEFT ONTO R	33 FOLLOW R33 T	O TUGELA FERRY TAXI RANK OFF- LOAD & LOAD AND RETURN	
12.2	2001BC2207BP1	0053084 - POMEROY TO DUNDEE			
	DUNDEE, FROM	Y TAXI RANK (SHEPSTONE STREET) TURN LEFT O WILSON STREET (R68) TURN RIGHT INTO VICTOR ND AND RETURN.	NTO R33 FOLLOW IA STREET (R68), I	R33 TO HELPMEKAAR, FOLLOW R33 TO WILSON STREET, FROM VICTORIA STREET (R68) TURN LEFT INTO TAXI RANK OFF	
12.3	LOAD AND LOAD	IS115122 - FROM POMEROY TAXI RANK (SHEPSTO D, ENTANYEZULU OFF LOAD AND LOAD, STRAIGHT IDIMBI OFF LOAD AND LOAD AND RETURN USING	TO MACHIJANE F	I LEFT INTO R33, TURN RIGHT P363(EMZWENI) PASS EMSITHA OFF OAD OFF LOAD AND LOAD, MKHAMU OFF LOAD AND LOAD, TURN 	
12.4	PASS MOZANE	IS115153 - FROM POMEROY TAXI RANK TURN RIGH DFF LOAD AND LOAD, KWAMAYITHANQAZE OFF LO LOAD AND LOAD, STRAIGHT TO ELENGE OFF LOAD	DAD AND LOAD, FO	OW R33 PASS BHOVINI TURN LEFT TO P32 OFF LOAD AND LOAD, DLLOW HELPMEKAAR ROAD (P32) AND TURN LEFT P361 PASS RETURN BACK USING THE SAME ROUTE.	
12.5	FROM POMERO	IS115184 - POMEROY TO EMTHALENI Y TAXI RANK TURN LEFT INTO R33, FOLLOW R33 A S OFF LOAD AND LOAD, PASS EMTHALENI OFF LO.	ND TURN LEFT D2 AD AND LOAD AND	2287, PASS GORDIN OFF LOAD AND LOAD, GO STRAIGHT WITH O RETURN USING THE SAME ROUTE.	
12.6	PICK AND DROF KWAMNYOVU P	P, FOLLOW P281 PASS KWASHANGASE PICK AND D	ROP, FOLLOW P2	W R33, TURN RIGHT INTO P281, FOLLOW P281 PASS ESTHUBINI 81 PASS GUNJANE OFF LOAD AND LOAD, FOLLOW P281 PASS A OFF LOAD AND LOAD UP TO EMANGWENI, ESDIBE PICK AND	
12.7	FROM POMERO LOAD, FOLLOW			R33 THEN TURN RIGHT INTO P281 PASS ESTHUBINI OFFLOAD AND MNYOVU OFFLOAD AND LOAD, PASS EMZWENI PICK AND DROP	
12.8	PASS GWAMAN D1273 FOLLOW	DA PICK AND DROP, PASS MAKHANKANÈ PICK ANI D1273 PASS EMBONGOLWENI PICK AND DROP, PA	D DROP, PASS MQ ASS ESKHALENI PI	I LEFT INTO R33 FOLLOW R33 TO ROAD FOUR PICK AND DROP, AWENI PICK AND DROP, PASS CHWAKA THEN TURN LEFT INTO CK AND DROP PASS ESDAKENI PICK AND DROP, PASS ND DROP AND RETURN BACK USING THE SAME ROUTE.	
12.9	GWAMANDA PIC	XK AND DROP, PASS MAKHANKANE PICK AND DRO PASS EMBONGOLWENI PICK AND DROP, PASS ES	P, PASS MQAWEN	I LEFT INTO R33 FOLLOW R33 UP TO ROAD FOUR PICK AND DROP II PICK AND DROP, PASS CHWAKA THEN TURN LEFT INTO D1273 IRN RIGHT TO KWAGXOBANYAWO PICK AND DROP AND RETURN	
12.10	FROM POMERO GWAMANDA PIC	71 - POMEROY TO EMAHLABA Y TAXI RANK (SHEPSTONE STREET) TURN LEFT IN K AND DROP PASS MAKHANKANE THEN TURN LEI K AND DROP AND RETURN BACK USING THE SAME	FT P365 PASS NTI	R33 TO ROUD FOUR PICK AND DROP TURN LEFT INTO P365 I PICK AND DROP PASS EHAWINI, EMNGENI, EMAZABELA,	
12.11	FROM POMERO AND DROP, PAS PASS EMBONGO	S MAKHANKANE PICK AND DROP PASS MOAWEN	I PICK AND DROP, W D1273 THEN TU	33 TO ROAD FOUR PICK AND DROP, FOLLOW GWAMANDA PICK PASS CHWAKA THEN TURN LEFT INTO D1273 FOLLOW D1273 RN RIGHT KWADUMA PICK AND DROP PASS OSIZWENI PICK AND RN BACK USING THE SAME ROUTE.	
12.12	FROM GREYTON PASS NGOME A	89 - POMEROY TO GREYTOWN WN TAXI RANK (SHEPSTONE STREET) TURN LEFT ND DROP OFF, FOLLOW R33 THEN TURN RIGHT IN EET UP TO GREYTOWN TAXI RANK DROP OFF ANI	TO R74, FOLLOW	/ R33 PASS TUGELA FERRY PASS KOPI, PASS KEATES DRIFT, R74 AND TURN LEFT INTO BELL STREET AND TURN LEFT INTO TURN USING THE SAME ROUTE.	

		transport		GAZETTE
\mathcal{Q}		Department:		LGKZNG46-2023-FEB
		Transport		
	Stationed Station	Province of KwaZulu-Natal		REGION: ALL
1)	Application Nur	nber: APP0150967	2)	Gazette Number: LGKZNG46-2023-FEB
3)	Applicant: MA (4)	Applicant Address:
	ID NO. 7911255 Association: PC	292089 DMEROY TAXI ASSOCIATION	ŗ	P.O BOX 2011 POMEROY 3020
5)	Existing Licenc ID NO. NOT APP	e Holder: NOT APPLICABLE PLICABLE	6)	Existing Licence Holder Address: NOT APPLICABLE
7)	Type of applica	tion: NEW OPERATING LICENCE	8)	Operating Licence Number: NOTAVAILABLE
9)	Vehicle Type: N	IINIBUS	10)	1 X 15 (SEATED) + 0 (STANDING)
11)	Region: UMZIN	YATHI		
12.1	2001BC2001BC0	00053078 - POMEROY TO TUGELA FERRY.		
	FROM POMERC	Y TAXI (SHEPSTONE STREET) TURN LEFT ONTO R33	3 FOLLOW R33 1	O TUGELA FERRY TAXI RANK OFF- LOAD & LOAD AND RETURN
12.2	2001BC2207BP1	0053084 - POMEROY TO DUNDEE		
	DUNDEE, FROM	Y TAXI RANK (SHEPSTONE STREET) TURN LEFT ON I WILSON STREET (R68) TURN RIGHT INTO VICTORIA AD AND RETURN.	TO R33 FOLLOW STREET (R68),	R33 TO HELPMEKAAR, FOLLOW R33 TO WILSON STREET, FROM VICTORIA STREET (R68) TURN LEFT INTO TAXI RANK OFF
12.3	LOAD AND LOA	NS115122 - FROM POMEROY TAXI RANK (SHEPSTON D, ENTANYEZULU OFF LOAD AND LOAD, STRAIGHT 1 LIDIMBI OFF LOAD AND LOAD AND RETURN USING TI	O MACHIJANE I	N LEFT INTO R33, TURN RIGHT P363(EMZWENI) PASS EMSITHA OFF ROAD OFF LOAD AND LOAD, MKHAMU OFF LOAD AND LOAD, TURN E.
12.4	PASS MOZANE	NS115153 - FROM POMEROY TAXI RANK TURN RIGHT OFF LOAD AND LOAD, KWAMAYITHANQAZE OFF LOA LOAD AND LOAD, STRAIGHT TO ELENGE OFF LOAD /	D AND LOAD, F	LOW R33 PASS BHOVINI TURN LEFT TO P32 OFF LOAD AND LOAD, OLLOW HELPMEKAAR ROAD (P32) AND TURN LEFT P361 PASS RETURN BACK USING THE SAME ROUTE.
12.5	FROM POMERC	NS115184 - POMEROY TO EMTHALENI IY TAXI RANK TURN LEFT INTO R33, FOLLOW R33 AN S OFF LOAD AND LOAD, PASS EMTHALENI OFF LOAI		2287, PASS GORDIN OFF LOAD AND LOAD, GO STRAIGHT WITH D RETURN USING THE SAME ROUTE.
12.6	PICK AND DROP KWAMNYOVU P	P, FOLLOW P281 PASS KWASHANGASE PICK AND DR	OP, FOLLOW P2	DW R33, TURN RIGHT INTO P281, FOLLOW P281 PASS ESTHUBINI 181 PASS GUNJANE OFF LOAD AND LOAD, FOLLOW P281 PASS LA OFF LOAD AND LOAD UP TO EMANGWENI, ESDIBE PICK AND
12.7	FROM POMERC LOAD, FOLLOW	NS115246 - POMEROY TO EMZENI Y TAXI RANK (SHEPSTONE STREET) TURN LEFT INT P281 TO KWASHANGASE PICK AND DROP, FOLLOW SING THE SAME ROUTE.	O R33, FOLLOW P281 PASS KW/	R33 THEN TURN RIGHT INTO P281 PASS ESTHUBINI OFFLOAD AND AMNYOVU OFFLOAD AND LOAD, PASS EMZWENI PICK AND DROP
12.8	PASS GWAMAN D1273 FOLLOW	DA PICK AND DROP, PASS MAKHANKANE PICK AND D1273 PASS EMBONGOLWENI PICK AND DROP, PAS	DROP, PASS MO S ESKHALENI P	N LEFT INTO R33 FOLLOW R33 TO ROAD FOUR PICK AND DROP, JAWENI PICK AND DROP, PASS CHWAKA THEN TURN LEFT INTO ICK AND DROP PASS ESDAKENI PICK AND DROP, PASS ND DROP AND RETURN BACK USING THE SAME ROUTE.
12.9	GWAMANDA PIO	CK AND DROP, PASS MAKHANKANE PICK AND DROP PASS EMBONGOLWENI PICK AND DROP, PASS ESKI	PASS MQAWE	N LEFT INTO R33 FOLLOW R33 UP TO ROAD FOUR PICK AND DROP II PICK AND DROP, PASS CHWAKA THEN TURN LEFT INTO D1273 JRN RIGHT TO KWAGXOBANYAWO PICK AND DROP AND RETURN
12.10	FROM POMERC GWAMANDA PIC	71 - POMEROY TO EMAHLABA Y TAXI RANK (SHEPSTONE STREET) TURN LEFT INT X AND DROP PASS MAKHANKANE THEN TURN LEFT K AND DROP AND RETURN BACK USING THE SAME F	P365 PASS NT	R33 TO ROUD FOUR PICK AND DROP TURN LEFT INTO P365 LI PICK AND DROP PASS EHAWINI, EMNGENI, EMAZABELA,
12.11	FROM POMERC AND DROP, PAS PASS EMBONG	SS MAKHANKANE PICK AND DROP, PASS MQAWENI F	PICK AND DROP D1273 THEN TU	33 TO ROAD FOUR PICK AND DROP, FOLLOW GWAMANDA PICK , PASS CHWAKA THEN TURN LEFT INTO D1273 FOLLOW D1273 JRN RIGHT KWADUMA PICK AND DROP PASS OSIZWENI PICK AND IRN BACK USING THE SAME ROUTE.
12.12	FROM GREYTO PASS NGOME A	69 - POMEROY TO GREYTOWN WN TAXI RANK (SHEPSTONE STREET) TURN LEFT IN ND DROP OFF, FOLLOW R33 THEN TURN RIGHT INT REET UP TO GREYTOWN TAXI RANK DROP OFF AND	O R74, FOLLOW	V R33 PASS TUGELA FERRY PASS KOPI, PASS KEATES DRIFT, R74 AND TURN LEFT INTO BELL STREET AND TURN LEFT INTO ETURN USING THE SAME ROUTE.

		transport Department: Transport Province of KwaZulu-Natal		GAZETTE LGKZNG46-2023-FEB REGION: ALL	
1)	Application Nur	nber: APP0150975	2)	Gazette Number: LGKZNG46-2023-FEB	
3)	Applicant: NP M ID NO. 63041206 Association: BE		4)	Applicant Address: PO BOX 397 BERGVILLE KWA-ZULU NATAL 3350	
5)	Existing Licence ID NO. NOT APP	e Holder: NOT APPLICABLE 'LICABLE	6)	Existing Licence Holder Address: NOT APPLICABLE	
7)	Type of applicat	ion: NEW OPERATING LICENCE	8)	Operating Licence Number: NOTAVAILABLE	
9)	Vehicle Type: M	INIBUS	10)	1 X 15 (SEATED) + 0 (STANDING)	
11)	Region: UTHUK	ELA			
12.1	1 2100192202DH10047634 - BERGVILLE TO LADYSMITH FROM BERGVILLE STREET TAXI RANK, STRAIGHT WITH HIGH STREET, TURN LEFT INTO SHARRAT STREET, TURN RIGHT INTO TATHAM ROAD, TURN RIGHT INTO KINGSWAY, TURN RIGHT INTO P340, TURN INTO P30 TURN LEFT INTO P110, TURN RIGHT INTO N11-1, TURN LEFT INTO MURCHISON STREET, TURN RIGHT INTO KING STREET, TURN LEFT TO INTO LYLLEL STREET, TURN RIGHT INTO LADYSMITH TAXI RANK.				
12.2	EMMAUSE TO B	047611 - EMMAUSE- BERGVILLE ERGVILLE, STRAIGHT WITH P394, TURN LEFT TO P10- RANK AND RETURN TO THE SAME ROUTE.	2, TURN LEFT	TO P11-1, TURN RIGHT TO WEST STREET, TURN LEFT TO	
12.3	FROM EMMAUS	0047637 - EMMAUSE- ESTCOURT E TAXI RANK STRAIGHT WITH P394, TURN RIGHT INTC 'COURT TAXI RANK AND RETURN INTO THE SAME RC		EFT INTO SHEPSTONE AVENUE, TURN RIGHT INTO LABERT, TURN	

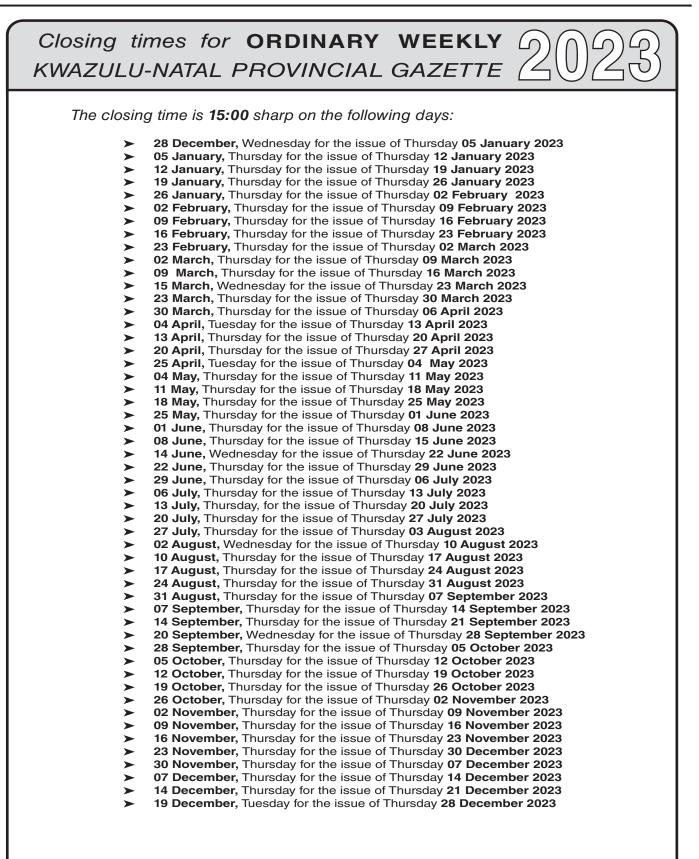
		transport Department: Transport Province of KwaZulu-Natal		GAZETTE LGKZNG46-2023-FEB REGION: ALL
1)	••	nber: APP0150976	2)	Gazette Number: LGKZNG46-2023-FEB
3)	Applicant: T MD ID NO. 7811235 Association: PC		4)	Applicant Address: PO BOX 2011 POMEROY
5)	Existing Licenc ID NO. NOT APF	e Holder: NOT APPLICABLE PLICABLE	6)	3020 Existing Licence Holder Address: NOT APPLICABLE
7)	Type of applica	tion: NEW OPERATING LICENCE	8)	Operating Licence Number: NOTAVAILABLE
9)	Vehicle Type: N	IINIBUS	10)	1 X 15 (SEATED) + 0 (STANDING)
11)	Region: UMZIN	YATHI		
12.1	2001BC2001BC0	00053078 - POMEROY TO TUGELA FERRY.		
	FROM POMERO	Y TAXI (SHEPSTONE STREET) TURN LEFT ONTO R33 FOLL	OW R33 1	O TUGELA FERRY TAXI RANK OFF- LOAD & LOAD AND RETURN
12.2	2001BC2207BP1	0053084 - POMEROY TO DUNDEE		
	FROM POMEROY TAXI RANK (SHEPSTONE STREET) TURN LEFT ONTO R33 FOLLOW R33 TO HELPMEKAAR, FOLLOW R33 TO WILSON STREET, DUNDEE, FROM WILSON STREET (R68) TURN RIGHT INTO VICTORIA STREET (R68), FROM VICTORIA STREET (R68) TURN LEFT INTO TAXI RANK OFF LOCAL AND LOAD AND RETURN.			
12.3	LOAD AND LOAI		CHIJANE	N LEFT INTO R33, TURN RIGHT P363(EMZWENI) PASS EMSITHA OFF ROAD OFF LOAD AND LOAD, MKHAMU OFF LOAD AND LOAD, TURN E.
12.4	PASS MOZANE		LOAD, F	LOW R33 PASS BHOVINI TURN LEFT TO P32 OFF LOAD AND LOAD, OLLOW HELPMEKAAR ROAD (P32) AND TURN LEFT P361 PASS RETURN BACK USING THE SAME ROUTE.
12.5	FROM POMERO	IS115184 - POMEROY TO EMTHALENI Y TAXI RANK TURN LEFT INTO R33, FOLLOW R33 AND TUR S OFF LOAD AND LOAD, PASS EMTHALENI OFF LOAD AND		2287, PASS GORDIN OFF LOAD AND LOAD, GO STRAIGHT WITH D RETURN USING THE SAME ROUTE.
12.6	PICK AND DROF	P, FOLLOW P281 PASS KWASHANGASE PICK AND DROP, FO	OLLOW P2	DW R33, TURN RIGHT INTO P281, FOLLOW P281 PASS ESTHUBINI 81 PASS GUNJANE OFF LOAD AND LOAD, FOLLOW P281 PASS LA OFF LOAD AND LOAD UP TO EMANGWENI, ESDIBE PICK AND
12.7	FROM POMERO LOAD, FOLLOW			R33 THEN TURN RIGHT INTO P281 PASS ESTHUBINI OFFLOAD AND MNYOVU OFFLOAD AND LOAD, PASS EMZWENI PICK AND DROP
12.8	PASS GWAMAN D1273 FOLLOW	IS115277 - FROM POMEROY TAXI RANK (SHEPSTONE STRI DA PICK AND DROP, PASS MAKHANKANE PICK AND DROP, D1273 PASS EMBONGOLWENI PICK AND DROP, PASS ESK IK AND DROP, PASS KWATHUSINI UP TO KWANOCOMBOSH	PASS MO HALENI P	N LEFT INTO R33 FOLLOW R33 TO ROAD FOUR PICK AND DROP, JAWENI PICK AND DROP, PASS CHWAKA THEN TURN LEFT INTO ICK AND DROP PASS ESDAKENI PICK AND DROP, PASS ND DROP AND RETURN BACK USING THE SAME ROUTE.
12.9	GWAMANDA PIC	CK AND DROP, PASS MAKHANKANE PICK AND DROP, PASS PASS EMBONGOLWENI PICK AND DROP, PASS ESKHALEN	MQAWEI	N LEFT INTO R33 FOLLOW R33 UP TO ROAD FOUR PICK AND DROP II PICK AND DROP, PASS CHWAKA THEN TURN LEFT INTO D1273 JRN RIGHT TO KWAGXOBANYAWO PICK AND DROP AND RETURN
12.10	FROM POMERO GWAMANDA PIO	71 - POMEROY TO EMAHLABA Y TAXI RANK (SHEPSTONE STREET) TURN LEFT INTO R33 X AND DROP PASS MAKHANKANE THEN TURN LEFT P365 < AND DROP AND RETURN BACK USING THE SAME ROUTE	PASS NT	R33 TO ROUD FOUR PICK AND DROP TURN LEFT INTO P365 LI PICK AND DROP PASS EHAWINI, EMNGENI, EMAZABELA,
12.11	FROM POMERO AND DROP, PAS PASS EMBONG	S MAKHANKANE PICK AND DROP, PASS MQAWENI PICK A	ND DROP 3 THEN TI	33 TO ROAD FOUR PICK AND DROP, FOLLOW GWAMANDA PICK , PASS CHWAKA THEN TURN LEFT INTO D1273 FOLLOW D1273 JRN RIGHT KWADUMA PICK AND DROP PASS OSIZWENI PICK AND IRN BACK USING THE SAME ROUTE.
12.12	FROM GREYTO PASS NGOME A		FOLLOW	V R33 PASS TUGELA FERRY PASS KOPI, PASS KEATES DRIFT, R74 AND TURN LEFT INTO BELL STREET AND TURN LEFT INTO ETURN USING THE SAME ROUTE.

		transport Department: Transport Province of KwaZulu-Natal		GAZETTE LGKZNG46-2023-FEB REGION: ALL				
1)	Application Nu	mber: APP0150977	2)	Gazette Number: LGKZNG46-2023-FEB				
3)	Applicant: T MDLETSHE ID NO. 7811235577080 Association: POMEROY TAXI ASSOCIATION		4)	Applicant Address: PO BOX 2011 POMEROY				
5)	Existing Licence ID NO. NOT AP	Se Holder: NOT APPLICABLE PLICABLE	6)	3020 Existing Licence Holder Address: NOT APPLICABLE				
7)	Type of applica	tion: NEW OPERATING LICENCE	8)	Operating Licence Number: NOTAVAILABLE				
9) 11)	Vehicle Type: M Region: UMZIN		10)	1 X 15 (SEATED) + 0 (STANDING)				
12.1	2001BC2001BC	00053078 - POMEROY TO TUGELA FERRY.						
	FROM POMERO)Y TAXI (SHEPSTONE STREET) TURN LEFT ONTO R33 F	OLLOW R33 T	O TUGELA FERRY TAXI RANK OFF- LOAD & LOAD AND RETURN				
12.2	2001BC2207BP	10053084 - POMEROY TO DUNDEE						
	DUNDEE, FROM	FROM POMEROY TAXI RANK (SHEPSTONE STREET) TURN LEFT ONTO R33 FOLLOW R33 TO HELPMEKAAR, FOLLOW R33 TO WILSON STREET, DUNDEE, FROM WILSON STREET (R68) TURN RIGHT INTO VICTORIA STREET (R68), FROM VICTORIA STREET (R68) TURN LEFT INTO TAXI RANK OFF LOCAL AND LOAD AND RETURN.						
12.3	KZNNRCBC601NS115122 - FROM POMEROY TAXI RANK (SHEPSTONE STREET) TURN LEFT INTO R33, TURN RIGHT P363(EMZWENI) PASS EMSITHA OFF LOAD AND LOAD, ENTANYEZULU OFF LOAD AND LOAD, STRAIGHT TO MACHIJANE ROAD OFF LOAD AND LOAD, MKHAMU OFF LOAD AND LOAD, TURN RIGHT TO KWALIDIMBI OFF LOAD AND LOAD AND RETURN USING THE SAME ROUTE.							
12.4	KZNNRCBC601NS115153 - FROM POMEROY TAXI RANK TURN RIGHT INTO R33, FOLLOW R33 PASS BHOVINI TURN LEFT TO P32 OFF LOAD AND LOAD, PASS MOZANE OFF LOAD AND LOAD, KWAMAYITHANQAZE OFF LOAD AND LOAD, FOLLOW HELPMEKAAR ROAD (P32) AND TURN LEFT P361 PASS DOUGLUS OFF LOAD AND LOAD, STRAIGHT TO ELENGE OFF LOAD AND LOAD AND RETURN BACK USING THE SAME ROUTE.							
12.5	KZNNRCBC601NS115184 - POMEROY TO EMTHALENI FROM POMEROY TAXI RANK TURN LEFT INTO R33, FOLLOW R33 AND TURN LEFT D2287, PASS GORDIN OFF LOAD AND LOAD, GO STRAIGHT WITH D2287 TO STARS OFF LOAD AND LOAD, PASS EMTHALENI OFF LOAD AND LOAD AND RETURN USING THE SAME ROUTE.							
12.6	KZNNRCBC601NS115215 - FROM POMEROY TAXI RANK TURN LEFT INTO R33, FOLLOW R33, TURN RIGHT INTO P281, FOLLOW P281 PASS ESTHUBINI PICK AND DROP, FOLLOW P281 PASS KWASHANGASE PICK AND DROP, FOLLOW P281 PASS GUNJANE OFF LOAD AND LOAD, FOLLOW P281 PASS KWAMNYOVU PICK AND DROP, PASS EZWENI, PASS KWANOGEJANE, KWAKHATHELA OFF LOAD AND LOAD UP TO EMANGWENI, ESDIBE PICK AND DROP AND RETURN USING THE SAME ROUTE.							
12.7	KZNNRCBC601NS115246 - POMEROY TO EMZENI FROM POMEROY TAXI RANK (SHEPSTONE STREET) TURN LEFT INTO R33, FOLLOW R33 THEN TURN RIGHT INTO P281 PASS ESTHUBINI OFFLOAD AND LOAD, FOLLOW P281 TO KWASHANGASE PICK AND DROP, FOLLOW P281 PASS KWAMNYOVU OFFLOAD AND LOAD, PASS EMZWENI PICK AND DROP AND RETURN USING THE SAME ROUTE.							
12.8	KZNNRCBC601NS115277 - FROM POMEROY TAXI RANK (SHEPSTONE STREET) TURN LEFT INTO R33 FOLLOW R33 TO ROAD FOUR PICK AND DROP, PASS GWAMANDA PICK AND DROP, PASS MAKHANKANE PICK AND DROP, PASS MOAWENI PICK AND DROP, PASS CHWAKA THEN TURN LEFT INTO D1273 FOLLOW D1273 PASS EMBONGOLWENI PICK AND DROP, PASS ESKHALENI PICK AND DROP PASS ESDAKENI PICK AND DROP, PASS KWATHISINI PICK AND DROP, PASS KWATHUSINI UP TO KWANOCOMBOSHE PICK AND DROP AND RETURN BACK USING THE SAME ROUTE.							
12.9	KZNNRCBC601NS115308 - FROM POMEROY TAXI RANK (SHEPSTONE STREET) TURN LEFT INTO R33 FOLLOW R33 UP TO ROAD FOUR PICK AND DROP GWAMANDA PICK AND DROP, PASS MAKHANKANE PICK AND DROP, PASS MQAWENI PICK AND DROP, PASS CHWAKA THEN TURN LEFT INTO D1273 FOLLOW D1273 PASS EMBONGOLWENI PICK AND DROP, PASS ESKHALENI THAN TURN RIGHT TO KWAGXOBANYAWO PICK AND DROP AND RETURN USING THE SAME ROUTE.							
12.10	KZPRERC2802371 - POMEROY TO EMAHLABA FROM POMEROY TAXI RANK (SHEPSTONE STREET) TURN LEFT INTO R33 FOLLOW R33 TO ROUD FOUR PICK AND DROP TURN LEFT INTO P365 GWAMANDA PICK AND DROP PASS MAKHANKANE THEN TURN LEFT P365 PASS NTILI PICK AND DROP PASS EHAWINI, EMNGENI, EMAZABELA, EMAHLABA PICK AND DROP AND RETURN BACK USING THE SAME ROUTE.							
12.11	FROM POMERO AND DROP, PAS PASS EMBONG	KZPRERC2802420 - POMEROY TO OTHAME FROM POMEROY TAXI RANK (SHEPSTONE STREE) TURN LEFT INTO R33 FOLLOW R33 TO ROAD FOUR PICK AND DROP, FOLLOW GWAMANDA PICK AND DROP, PASS MAKHANKANE PICK AND DROP, PASS MQAWENI PICK AND DROP, PASS CHWAKA THEN TURN LEFT INTO D1273 FOLLOW D1273 PASS EMBONGOLWENI PASS ESIKHALENI PICK AND DROP FOLLOW D1273 THEN TURN RIGHT KWADUMA PICK AND DROP PASS OSIZWENI PICK AND DROP PASS EMMWELE PICK AND DROP UP TO OTHAME PICK AND DROP AND RETURN BACK USING THE SAME ROUTE.						
12.12								

		transport Department: Transport Province of KwaZulu-Natal		GAZETTE LGKZNG46-2023-FEB REGION: ALL
1)	Application Nun	nber: APP0150978	2)	Gazette Number: LGKZNG46-2023-FEB
3)	Applicant: ZZ NDEBELE ID NO. 5004040980085 Association: BERGVILLE TAXI ASSOCIATION		4)	Applicant Address: P.O BOX 397 BERGVILLE 3350
5)	Existing Licence Holder: NOT APPLICABLE ID NO. NOT APPLICABLE		6)	Existing Licence Holder Address: NOT APPLICABLE
7)	Type of applicat	ion: NEW OPERATING LICENCE	8)	Operating Licence Number: NOTAVAILABLE
9)	Vehicle Type: M	INIBUS	10)	1 X 15 (SEATED) + 0 (STANDING)
11)	Region: UTHUK	ELA		
12.1	2202F721001900047618 - SANDLWANA - BERGVILLE FROM SANDLWANA TAXI RANK, STRAIGHT WITH P1359 TO BERGVILLE, RETURN ON THE SAME ROUTE.			

		transport Department: Transport Province of KwaZulu-Natal		GAZETTE LGKZNG46-2023-FEB REGION: ALL	
1)	Application Nun	nber: APP0150984	2)	Gazette Number: LGKZNG46-2023-FEB	
3)	Applicant: RM M ID NO. 44120351 Association: IN		4)	Applicant Address: PO BOX 1201 OSIZWENI 2940	
5)	Existing Licence ID NO. NOT APP	e Holder: NOT APPLICABLE PLICABLE	6)	Existing Licence Holder Address: NOT APPLICABLE	
7)	Type of applicat	ion: NEW OPERATING LICENCE	8)	Operating Licence Number: LGKZN0103000788	
9)	Vehicle Type: M	INIBUS	10)	1 X 15 (SEATED) + 0 (STANDING)	
11)	Region: AMAJUI	BA			
12.1	2202BQ2207BP10054548 - DANNHAUSER TO DUNDEE FROM DANNHAUSER TAXI RANK PASS STEELDRIFT ROAD PASS HATTINGSPRUIT ENTER DUNDEE ON KARELS ROAD TO DUNDEE TAXI RANK AND RETURN.				
12.2	2202BQ2202BQ00054551 - DANNHAUSER TO NEWCASTLE FROM DANNHAUSER TAXI PROCEED ENTER N11, TURN RIGHT PASS BALLENGEICH PASS KILBARCHEN TURN LEFT, PROCEED ENTER ON ALLEN STREET TO TAXI RANK AND RETURN.				
12.3	2202BQ2202DH10054553 - DANNHAUSER TO LADYSMITH FROM DANNHAUSER TAXI RANK PROCEED ON MARIE STREET TO N11 TURN LEFT PASS SUNSET HOTEL PASS BLATBACK ENTER LADYSMITH ON ALEN ROAD TURN LEFT TO TAXI RANK AND RETURN.				
12.4	2202BQ2206LS10054554 - DANNHAUSER TO DURBAN FROM DANNHAUSER RANK, PROCEED TO N11 TURN LEFT PASS SUNSET HOTEL PASS BLATBACK LUFORE ENTER LADYSMITH TURN LEFT PROCEED TO PIETERS ENTER N11, TURN LEFT PASS COLENSO PASS ESTCOURT ON ULTRA CITY PASS MOOIRIVER PASS TOLLGATE PASS PIETERMARITZBURG, PINETOWN ENTER DURBAN ON BEREA ROADTURN LEFT ON ALBERT STREET TO WORBAN STATION TAXI RANK AND RETURN.				
12.5	2202BQ2207BP10054556 - NYANYADU TO DUNDEE FROM NYANYADU TAXI RANK TO DUNDEE PASS SHONGWE NEW MINE ENTERS DUNDEE WILSONS STREET TO TAXI RANK.				
12.6	2202BQ2207J510054580 - DANNHAUSER TO VRYHEID FROM DANNHAUSER PASSES DUNDEE, PASS TAY SIDE, STRAIGHT TO VRYHEID TAXI RANK AND RETURN.				

This gazette is also available free online at www.gpwonline.co.za



Printed by and obtainable from the Government Printer, Bosman Street, Private Bag X85, Pretoria, 0001. Contact Centre Tel: 012-748 6200. eMail: info.egazette@gpw.gov.za Publications: Tel: (012) 748 6053, 748 6061, 748 6065