

KwaZulu-Natal Province KwaZulu-Natal Provinsie

Isifundazwe saKwaZulu-Natali

# Provincial Gazette • Provinsiale Koerant • Igazethi Yesifundazwe


(Registered at the post office as a newspaper) • (As 'n nuusblad by die poskantoor geregistreer) (Irejistiwee njengephephandaba eposihhovisi)

Vol: 17

PIETERMARITZBURG 23 MARCH 2023 23 MAART 2023

No: 2523

PART 1 OF 3



a

# **IMPORTANT NOTICE:**

THE GOVERNMENT PRINTING WORKS WILL NOT BE HELD RESPONSIBLE FOR ANY ERRORS THAT MIGHT OCCUR DUE TO THE SUBMISSION OF INCOMPLETE / INCORRECT / ILLEGIBLE COPY.

NO FUTURE QUERIES WILL BE HANDLED IN CONNECTION WITH THE ABOVE.

## Contents

No.		Gazette No.	Page No.
	<b>GENERAL NOTICES • ALGEMENE KENNISGEWINGS</b>		
58	Local Government: Municipal Property Act of 2004 (Act No 6 of 2004): Public notice calling for inspection of the Impendle Municipality 2023/2024 Supplementary Valuation Roll Number Three (3) and lodging of objections	2523	3
	MUNICIPAL NOTICES • MUNISIPALE KENNISGEWINGS		
239	Local Government Municipal Property Rates Act, 2004 (Act No. 6 of 2004): Mandeni Municipality: Public notice calling for the inspection of the valuation roll and lodging of objections	2523	5
	<b>PROVINCIAL NOTICES • PROVINSIALE KENNISGEWINGS</b>		
447	Division of Revenue Act, 2023: Transfer of funds to municipalities: Economic Development, Tourism and Environmental Affairs	2523	6
448	Division of Revenue Act, 2022: Publishing of planned expenditure for accredited municipalities: Human Settlements	2523	27
449	Road Carrier Permits: KwaZulu-Natal	2523	29

## GENERAL NOTICES • ALGEMENE KENNISGEWINGS

### **GENERAL NOTICE 58 OF 2023**

#### UMKHANDLU WASEKHAYA IMPENDLE

Private Bag X 512 Impendle 3227



Tel: 033/996 0771 Fax: 033/996 0852

#### IMPENDLE LOCAL MUNICIPALITY

# PUBLIC NOTICE CALLING FOR INSPECTION OF THE IMPENDLE MUNICIPALITY 2023/2024 SUPLEMENTARY VALUATION ROLL NUMBER THREE(03) AND LODGING OF OBJECTIONS

Notice is hereby given in terms of Section 49 (1) (a) read with Section 78 (2) of the Local Government: Municipal Property Act of 2004 (Act No 6 of 2004), hereinafter referred to as the "Act" that supplementary valuation roll for the financial year 2023/2024 is open for public inspection at the Municipal Offices listed below during office hours: 07h: 45 to 16h: 00, Monday to Friday from **20 March 2023 to 05 May 2023**. In addition the Supplementary Valuation Roll number three(03) is available on the municipal website <u>www.impendle.gov.za</u> and at the following municipal premises:

- 1. Impendle Library
- 2. Impendle Local Municipality: 21 Mafahleni Street, Impendle
- 3. Impendle Thusong Offices: Lot 38 Cnr of Mafahleni and Khwezi Street
- 4. Inzinga Library

An invitation is hereby made in terms of Section 49 (1) (a) (i) read with Section 78(2) of the Act that the owner of property or the person who so desires should lodge an objection with the Municipal Manager in respect of any matter reflected, or omitted from the valuation roll within the above mentioned period.

Attention is specifically drawn to the fact that in terms of Section 50 (2) of the Act that an objection must be in relation to the specific individual property and not against the valuation roll as such. The form for lodging of objection is obtainable at the Municipal Offices, listed above or the Municipal website: www.impendle.gov.za and will be available as from the 20 March 2023.

The completed forms must be returned to the following address: The Municipal Manager, iMpendle Local Municipality, 21 Mafahleni Street, Impendle, 3227.

For enquiries, please contact Ms Bawinile Mkhize and Mr Mthokozisi Funeka on 033 9966020 or 033 996021 during office hours.

Mr ZC Tshabalala Acting Municipal Manager

# ISAZISO SOMPHAKATHI NGETHUBA LOKUHLOLA ISCHIBIYELO SOHLA LWESITHATHU LAMANANI EZAKHIWO NOKUPHIKISANA NAMANANI ANQUNYIWE.

Lesi yisaziso ngaphansi komthetho wesigaba 49 (1)(a)(i) sifundwa nesigaba 78(2) somthetho sika hulumeni wase Khaya nentela yezomhlaba yo MTHETHO No.6 ka 2004, lapha ozobizwa ngo "Mthetho" wokuthi isichibiyelo sohla lwamanani ezakhiwo esimaqondana nonyaka wezimali osukela ngo 2023/2024 sesiyatholakala kwabafisa ukusihlola emahhovisi oMphathi ka Masipala, Emtapweni wezincwadi wase Mpendle nase Thusong Centre ngezikhathi zokusebenza kusuka ngo 07h:45 kuya ku 16h:00 kusukela mhla zingu **20 Mashi 2023 kuya zingu 05 May 2023.** 

Ngaphezu kwalokhu loluhla luyatholakala futhi kule website: www.impendle.gov.za, ngaphansi kwesigaba 49(1)(a)(i) sifundwa nesigaba 78(2) soMthetho noma yimuphi umuntu ongumnikazi womhlaba /wesakhiwo noma omunye umuntu ofisayo ukwenze njalo angafaka isikhalazo ku Mphathi ka Masipala maqondana nanoma yini ekule sichibiyelo sohla lwamanani ezakhiwo/umhlaba noma engafakangwa kusona ngalesisikhathi isishiwo ngenhla.

Kuyacelwa ukuba umphakathi uqaphela ikakhulukazi iphuzu lokuthi ngokwesigaba 50(2) so Mthetho isikhalazo noma ukuphikisana kumele kube ngokuqondene nesakhiwo esithile, kungabi ukuphikisa loluhlu uqobo lwalo.

Ifomu lokufaka isikhalazo liyatholakala kuleli kheli elilandelayo 21 Mafahleni Street, Impendle, 3227 noma kwi website ethi: <u>www.impendle.gov.za</u>. Ungalithola ukuthi ukwazi ukulibona kulezindawo ezilandeyo:

- 1. Impendle Library(Emtapweni wezincwadi e Village)
- 2. Impendle Thusong Centre(e Thusong )ekhoneni lika 38 Mafahleni Street no Khwezi Street
- 3. Emahovisini ka Masipala wase Mpendle(Village) 21 Mafahleni Street
- 4. Inzinga Library (Emtapweni wezincwadi eNzinga )

Imininingwane eminye nemibuzo ungaxhumana no Ms. Bawinile Mkhize noma Nksz BS Mkhize kulezinombolo ezilandelayo: 033-9966020 noma 0339966021 ngezikhathi zomsebenzi.

Amafomu asegcwalisiwe kumele abuyiselwe kuleli kheli elilandelayo:

The Municipal Manager, Impendle Local Municipality Private Bag x 512 Impendle 3227 Inombolo yocingo: 033- 9960771

Mnu. ZC Tshabalala uMphathi kaMasipala

# MUNICIPAL NOTICE 239 OF 2023



Tel 032 456 8200 Fax 032 456 2504 / 086 568 9741

Email ceo@mandeni.gov.za

2 Kingfisher Road, Mandeni, KwaZulu Natal, 4490, South Africa PO Box 144, Mandeni, 4490

www.mandeni.gov.za

#### MANDENI MUNICIPALITY

#### **MUNICIPAL NOTICE NUMBER: PN 20/2023**

#### PUBLIC NOTICE CALLING FOR THE INSPECTION OF THE VALUATION ROLL AND LODGING OF OBJECTIONS

Notice is hereby given in terms of Section 49(1)(a)(i) of the Local Government Municipal Property Rates Act, 2004 (Act No. 6 of 2004), hereinafter referred to as the "Act", that the Valuation Roll for the financial years 2023/2024 to 2027/2028 is open for public inspection at the Mandeni Municipal offices or on the website <u>http://www.mandeni.gov.za</u>, from 17 March 2023 to 02 May 2023. An invitation is hereby made in terms of section 49(1)(a)(ii) of the Act that any owner of property or other person who so desires should lodge an objection with the municipal manager in respect of any matter reflected in, or omitted from, the property valuation roll, within the above-mentioned period.

Attention is specifically drawn to the fact that an objection must be in relation to a specific individual property and not against the property valuation roll as such. The form for the lodging of an objection is obtainable at the municipal offices in Mandeni. For enquiries, please contact the Revenue Office at (032) 456 8290.

The completed forms must be returned to Mandeni Municipal Offices, No 02 King Fisher Road, Mandeni, or e-mail to, <u>senzo.makhoba@mandeni.gov.za</u>, no later than 02 May 2023.

Municipal Manager Mr. S G Khuzwayo PO Box 144 Mandeni 4490

2 Kingfisher Road, Mandeni 4490

Executive Committee

Cllr. TP Mdlalose (Mayor) | Cllr. BL Magwaza (Deputy Mayor) | Cllr. PM Sishi (Speaker) | Ex Officio Mr S Khuzwayo (Municipal Manager) Cllr. SZ Mdletshe | Cllr. ST Magwaza | Cllr. M Shelembe | Cllr. MS Mdunge | Cllr. M Mthembu



## **PROVINCIAL NOTICES • PROVINSIALE KENNISGEWINGS**

### **PROVINCIAL NOTICE 447 OF 2023**

#### PROVINCIAL GAZETTE TRANSFER OF FUNDS TO MUNICIPALITIES

The Provincial Treasury hereby publishes transfers to municipalities in terms of Section 29(2)(i) of the Division of Revenue Act, 2023

	la fa um atía n	Name:	Informal	Economy Infr	astructure	
	<u>Information</u>		Name of Municipality	2023/24 Allocation R'000	2024/25 Allocation R'000	2025/26 Allocation R'000
Purpose:	* For development of informal trader stalls,	A KZN2000	eThekwini			
	ablution and other facilities for informal traders	Total: Ugu Municip		-		
	traders	B KZN212 B KZN213	uMdoni uMzumbe			
		B KZN214	uMuziwabantu			
		B KZN216	Ray Nkonyeni			
M	* Number of DI ED employment over editors	C DC21	Ugu District Municipality			
Measurable Outputs:	<ul> <li>* Number of RLED employment supporting interventions</li> </ul>	Total: uMgungund B KZN221	ovu Municipalities uMshwathi	1 000	•	
	Interventions	B KZN221 B KZN222	uMngeni			
		B KZN223	Mpofana			
		B KZN224	Mpendle			
		B KZN225	Msunduzi	1 000		
		B KZN226	Mkhambathini			
		B KZN227	Richmond			
Monitoring System:	* Project Management Committees	C DC22	uMgungundlovu District Municipality			
	<ul> <li>* Project Steering Committees</li> <li>* Spot checks and site visits</li> </ul>	Total: uThukela Mu B KZN235		2 000		
	* Monthly reporting	B KZN235 B KZN237	Okhahlamba iNkosi Langalibalele			
	* Transfer contract	B KZN237 B KZN238	Nkosi Langalibalele Alfred Duma	2 000		
		C DC23	uThukela District Municipality	2 000		
		Total: uMzinyathi M		2 000		
		B KZN241	eNdumeni			
		B KZN242	Nguthu			
		B KZN244 B KZN245	uMsinga uMvoti	2 000		
		B KZN245 C DC24	uMvoti uMzinyathi District Municipality			
Conditions:	* As per transfer contract	Total: Amajuba Mu				
onations.		B KZN252	Newcastle			
		B KZN253	eMadlangeni			
		B KZN254	Dannhauser			
		C DC25	Amajuba District Municipality			
		Total: Zululand Mu		2 000		
Allocation Criteria:	* Stall allocation as per Municipal Informal	B KZN261	eDumbe			
	Economy Policy and related allocation and tariff criteria	B KZN262 B KZN263	uPhongolo AbaQulusi	2 000		
		B KZN265	Nongoma	2 000		
		B KZN266	Ulundi			
		C DC26	Zululand District Municipality			
		Total: uMkhanyaku		4 500		
		B KZN271	uMhlabuyalingana	4 500		
		B KZN272 B KZN275	Jozini Mtubatuba			
		B KZN275 B KZN276	Big Five Hlabisa			
		C DC27	uMkhanyakude District Municipality			
		Total: King Cetshw		1 000		
		B KZN281	uMfolozi	1 000		
		B KZN282	uMhlathuze			
Projected Life:	* Current year	B KZN284	uMlalazi			
		B KZN285 B KZN286	Mthonjaneni Nkandla			
		B KZN286 C DC28	Nkandla King Cetshwayo District Municipality			
		Total: iLembe Mun			-	
MTEF Allocation:		B KZN291	Mandeni			
	R thousand		KwaDukuza			1
2023/		B KZN293	Ndwedwe			
2024/		B KZN294	Maphumulo			1
2025/	26	C DC29	iLembe District Municipality			
		Total: Harry Gwala B KZN433	Municipalities Greater Kokstad	3 000 1 000		
		B KZN433 B KZN434	Greater Kokstad uBuhlebezwe	2 000		
Payment schedule:	* Once off transfers or tranches as per	B KZN434	uBuriebezwe uMzimkhulu	2 000		
<u></u>	transfer contract	B KZN436	Dr Nkosazana Dlamini Zuma			1
		C DC43	Harry Gwala District Municipality			
		Unallocated				
		Total		15 500		

The Provincial Treasury hereby publishes transfers to municipalities in terms of Section 29(2)(i) of the Division of Revenue Act, 2023 Vote 4: Economic Development, Tourism and Environmental Affairs

		Name:	Municipal Employment Initiative					
	<u>Information</u>		Name of Municipality	2023/24 Allocation R'000	2024/25 Allocation R'000	2025/26 Allocation R'000		
Purpose:	* To provide financial and non-financial support	A KZN2000	eThekwini					
	for municipal employment initiatives that	Total: Ugu Municipa		2 000	-	-		
	support small, informal and local enterprises	B KZN212 B KZN213	uMdoni uMzumbe	1 000 1 000				
		B KZN214	uMuziwabantu					
		B KZN216	Ray Nkonyeni					
Maggurable Outpute:	* Number of municipalities supported with	C DC21	Ugu District Municipality	0.000				
Measurable Outputs:	<ul> <li>Number of municipalities supported with funding for municipal employment schemes</li> </ul>	Total: uMgungundlo B KZN221		2 000	-	-		
	tanang to manopar onproyment concined	B KZN221 B KZN222	uMshwathi uMngeni	1 000				
		B KZN223	Mpofana					
		B KZN224	iMpendle					
		B KZN225	Msunduzi	1 000				
		B KZN226 B KZN227	Mkhambathini Richmond					
Monitoring System:	* Transfer contract	C DC22	uMgungundlovu District Municipality					
	* Project Management Committees	Total: uThukela Mur		500	-	-		
	* Monthly reporting	B KZN235	Okhahlamba					
	* Observation of selection and award processes	B KZN237	iNkosi Langalibalele					
	* Spot checks and site visits	B KZN238	Alfred Duma	500				
		C DC23 Total: uMzinyathi M	uThukela District Municipality					
		B KZN241	eNdumeni					
		B KZN242	Nquthu					
		B KZN244	uMsinga					
		B KZN245	uMvoti					
Conditions:	* As per transfer contract	C DC24	uMzinyathi District Municipality	500				
onditions:		Total: Amajuba Mun B KZN252	Newcastle	500	•	-		
		B KZN252	eMadlangeni	500				
		B KZN254	Dannhauser					
		C DC25	Amajuba District Municipality					
Allocation Critaria		Total: Zululand Mun		-	-	-		
Allocation Criteria:	<ul> <li>Open local call for proposals as per municipal guidelines and application processes, to select</li> </ul>	B KZN261 B KZN262	eDumbe uPhongolo					
	local beneficiaries	B KZN263	AbaQulusi					
		B KZN265	Nongoma					
		B KZN266	Ulundi					
		C DC26	Zululand District Municipality					
		Total: uMkhanyakuo B KZN271	uMhlabuyalingana	-	-	-		
		B KZN272	Jozini					
		B KZN275	Mtubatuba					
		B KZN276	Big Five Hlabisa					
		C DC27 Total: King Cetshwa	uMkhanyakude District Municipality avo Municipalities	-		-		
		B KZN281	uMfolozi					
		B KZN282	uMhlathuze					
Projected Life:	* Current year	B KZN284	uMlalazi					
		B KZN285	Mthonjaneni					
		B KZN286 C DC28	Nkandla King Cetshwayo District Municipality					
		Total: iLembe Munic		-		-		
MTEF Allocation:		B KZN291	Mandeni					
	R thousand		KwaDukuza					
2023/2 2024/2			Ndwedwe					
2024/2 2025/2		B KZN294 C DC29	Maphumulo iLembe District Municipality					
2020/2	-	Total: Harry Gwala		-	-	-		
		B KZN433	Greater Kokstad					
		B KZN434	uBuhlebezwe					
Payment schedule:	* Once-off transfers as per transfer agreements	B KZN435	uMzimkhulu					
		B KZN436 C DC43	Dr Nkosazana Dlamini Zuma					
		C DC43 Unallocated	Harry Gwala District Municipality					
		Total		5 000				

The Provincial Treasury hereby publishes transfers to municipalities in terms of Section 29(2)(i) of the Division of Revenue Act, 2023 <u>Vote 4: Economic Development, Tourism and Environmental Affairs</u>

		Na	ame:	<u> </u>	Margate Airpo	<u>rt</u>	
	Information			Name of Municipality	2023/24 Allocation R'000	2024/25 Allocation R'000	2025/26 Allocation R'000
Purpose:	* Infrastructure upgrade at Margate Airport -		KZN2000	eThekwini			
	terminal building construction		gu Municip KZN212	alities uMdoni	2 000	-	-
			KZN212 KZN213	uMzumbe			
			KZN214	uMuziwabantu			
		B C	KZN216 DC21	Ray Nkonyeni Ugu District Municipality	2 000		
Measurable Outputs:	* Civil Aviation Authority (CAA) compliant			ovu Municipalities	-		
· · · ·	security perimeter fence		KZN221	uMshwathi			
			KZN222	uMngeni			
			KZN223	Mpofana			
			KZN224 KZN225	iMpendle Msunduzi			
			KZN225	Mkhambathini			
			KZN227	Richmond			
Monitoring System:	* Inspection visits and meetings with	с	DC22	uMgungundlovu District Municipality			
	service provider and stakeholders	Total: u1	Thukela Mu	nicipalities		-	-
			KZN235	Okhahlamba			
			KZN237	iNkosi Langalibalele			
		BC	KZN238 DC23	Alfred Duma uThukela District Municipality			
		-		lunicipalities		-	-
			KZN241	eNdumeni			
			KZN242	Nquthu			
			KZN244	uMsinga			
		B	KZN245 DC24	uMvoti uMzinyathi District Municipality			
Conditions:	* The grant shall solely be used for	- ĭ	majuba Mu			-	
	infrastructure upgrade		KZN252	Newcastle			
		в	KZN253	eMadlangeni			
			KZN254	Dannhauser			
		C	DC25	Amajuba District Municipality			
Allocation Criteria:	* KZN Regional Aviation Strategy		ululand Mu KZN261	eDumbe	-	-	-
<u>, arouadon ontonan</u>	helt regional / tration of alogy		KZN262	uPhongolo			
			KZN263	AbaQulusi			
			KZN265	Nongoma			
		B C	KZN266 DC26	Ulundi Zululand District Municipality			
				Zululand District Municipality de Municipalities	-	-	
			KZN271	uMhlabuyalingana			
			KZN272	Jozini			
			KZN275	Mtubatuba			
		B C	KZN276 DC27	Big Five Hlabisa uMkhanyakude District Municipality			
		Total: Ki		ayo Municipalities	-	-	
		в	KZN281	uMfolozi			
<b>.</b>	* 0		KZN282	uMhlathuze			
Projected Life:	* Current year		KZN284 KZN285	uMlalazi Mthenioneni			
			KZN285 KZN286	Mthonjaneni Nkandla			
		C	DC28	King Cetshwayo District Municipality			
		Total: iL	.embe Muni			-	-
MTEF Allocation:			KZN291	Mandeni			
2023/2	4 2 000		KZN292 KZN293	KwaDukuza			
2023/2 2024/2			KZN293 KZN294	Ndwedwe Maphumulo			
2025/2		C	DC29	iLembe District Municipality			
				Municipalities	-	-	-
			KZN433	Greater Kokstad			
Deveneent ook - dodoo	* Single transhe		KZN434	uBuhlebezwe			
Payment schedule:	* Single tranche		KZN435	uMzimkhulu Dr. Nkosozona Dlamini Zuma			
		B	KZN436 DC43	Dr Nkosazana Dlamini Zuma Harry Gwala District Municipality			
		Unalloc					
		Total			2 000		

The Provincial Treasury hereby publishes transfers to municipalities in terms of Section 29(2)(i) of the Division of Revenue Act, 2023 Vote 4: Economic Development, Tourism and Environmental Affairs

			Name	e:	Piete	rmaritzburg A	<u>irport</u>	
	Information				Name of Municipality	2023/24 Allocation R'000	2024/25 Allocation R'000	2025/26 Allocation R'000
Purpose:	<ul> <li>Infrastructure upgrades at PMB Airpo</li> </ul>		A KZN	2000	eThekwini			
	* Illumination of fence and runway CCT	rv .	Total: Ugu M			-	-	
			B KZN B KZN		uMdoni uMzumbe			
					uMuziwabantu			
			B KZN	N216 I	Ray Nkonyeni			
					Ugu District Municipality			
Measurable Outputs:	* Illumination of fence and runway CCT	rv -	-	-	ru Municipalities	3 000	-	
			B KZN B KZN		uMshwathi uMngeni			
			B KZN		Mpofana			
			B KZN		Mpendle			
			B KZN		Msunduzi	3 000		
			B KZN		Mkhambathini			
					Richmond			
Monitoring System:	<ul> <li>Inspection visits and meetings with apprice provider and stakeholders</li> </ul>				uMgungundlovu District Municipality			
	service provider and stakeholders		Total: uThuk				-	
					Okhahlamba			
					iNkosi Langalibalele			
					Alfred Duma uThukela District Municipality			
			Total: uMziny			-		
			B KZN		eNdumeni			
					Nquthu			
			B KZN		uMsinga			
					uMvoti			
<b>0</b>	* The grant shall calculate used for				uMzinyathi District Municipality			
onditions:	<ul> <li>* The grant shall solely be used for infrastructure upgrade at airport</li> </ul>		Total: Amaju B KZN		cipalities Newcastle			
	initiastructure upgrade at an port				eMadlangeni			
					Dannhauser			
					Amajuba District Municipality			
			Total: Zulula	ind Munic	cipalities	-	-	
Allocation Criteria:	* KZN Regional Aviation Strategy		B KZN		eDumbe			
			B KZN B KZN		uPhongolo			
			B KZN		AbaQulusi Nongoma			
					Ulundi			
					Zululand District Municipality			
			Total: uMkha		Municipalities	-	-	
			B KZN		uMhlabuyalingana			
			B KZN		Jozini			
			B KZN B KZN		Mtubatuba Big Five Hlabisa			
					Big Five Hiabisa uMkhanyakude District Municipality			
					o Municipalities	-	-	
					uMfolozi			_
					uMhlathuze			
Projected Life:	* Current year		B KZN		uMlalazi			
					Mthonjaneni Nkandla			
					Nkandia King Cetshwayo District Municipality			
			Total: iLemb			<u> </u>	-	
MTEF Allocation:			B KZN		Mandeni			
		housand			KwaDukuza			
2023/2		3 000			Ndwedwe			
2024/2					Maphumulo			
2025/2	20		C DC Total: Harry (		Lembe District Municipality	<b>├</b> ─── <b>├</b>		
					unicipalities Greater Kokstad		-	
					uBuhlebezwe			
Payment schedule:	* Single tranche to municipality		B KZN		uMzimkhulu			
			B KZN		Dr Nkosazana Dlamini Zuma			
			C DC		Harry Gwala District Municipality			
			Unallocated	1				
			Total			3 000	-	

The Provincial Treasury hereby publishes transfers to municipalities in terms of Section 29(2)(i) of the Division of Revenue Act, 2023 <u>Vote 4: Economic Development, Tourism and Environmental Affairs</u>

			Name:	Prince Mangosuthu Buthelezi Airport			
	Information			Name of Municipality	2023/24 Allocation R'000	2024/25 Allocation R'000	2025/26 Allocation R'000
Purpose:	* Terminal repairs at Prince		A KZN2000	eThekwini			
	Mangosuthu Buthelezi Airport		Total: Ugu Municip B KZN212	uMdoni	-	-	-
			B KZN212	uMzumbe			
			B KZN214	uMuziwabantu			
			B KZN216 C DC21	Ray Nkonyeni Ugu District Municipality			
Measurable Outputs:	* Terminal repaired		Total: uMgungundi		-	-	-
			B KZN221	uMshwathi			
			B KZN222	uMngeni			
			B KZN223 B KZN224	Mpofana iMpendle			
			B KZN225	Msunduzi			
			B KZN226	Mkhambathini			
	* Inconsting visite and meetings with		B KZN227	Richmond			
Monitoring System:	<ul> <li>Inspection visits and meetings with service provider and stakeholders</li> </ul>		C DC22	uMgungundlovu District Municipality			
			Total: uThukela Mu B KZN235	nicipalities Okhahlamba		-	
			B KZN235 B KZN237	iNkosi Langalibalele			
			B KZN238	Alfred Duma			
			C DC23	uThukela District Municipality			
			Total: uMzinyathi M		-	-	-
			B KZN241 B KZN242	eNdumeni Nguthu			
			B KZN244	uMsinga			
			B KZN245	uMvoti			
<b>a</b>	* The second deall establish a constant for		C DC24	uMzinyathi District Municipality			
Conditions:	<ul> <li>The grant shall solely be used for infrastructure upgrade at airport</li> </ul>		Total: Amajuba Mur B KZN252	nicipalities Newcastle	-		•
	initiastructure upgrade at an port		B KZN252	eMadlangeni			
			B KZN254	Dannhauser			
			C DC25	Amajuba District Municipality			
Allocation Critario	* KZN Designed Aviation Otherson		Total: Zululand Mur		2 000	-	-
Allocation Criteria:	* KZN Regional Aviation Strategy		B KZN261 B KZN262	eDumbe uPhongolo			
			B KZN263	AbaQulusi			
			B KZN265	Nongoma			
			B KZN266 C DC26	Ulundi Zulular d District Marcials all'h	0.000		
			Total: uMkhanyaku	Zululand District Municipality de Municipalities	2 000		-
			B KZN271	uMhlabuyalingana			
			B KZN272	Jozini			
			B KZN275 B KZN276	Mtubatuba			
			B KZN276 C DC27	Big Five Hlabisa uMkhanyakude District Municipality			
			Total: King Cetshw	ayo Municipalities	-		-
			B KZN281	uMfolozi			
Projected Life:	* Current year		B KZN282 B KZN284	uMhlathuze uMlalazi			
			B KZN285	Mthonjaneni			
			B KZN286	Nkandla			
			C DC28	King Cetshwayo District Municipality			
MTEF Allocation:			Total: iLembe Muni B KZN291	cipalities Mandeni	· · · ·		•
Allocation.	R	thousand	B KZN291	KwaDukuza			
2023/24		2 000	B KZN293	Ndwedwe			
2024/25			B KZN294	Maphumulo			
2025/26			C DC29 Total: Harry Gwala	iLembe District Municipality			
			B KZN433	Greater Kokstad		-	•
			B KZN434	uBuhlebezwe			
					1		
Payment schedule:	* Single tranche to municipality		B KZN435	uMzimkhulu			
Payment schedule:	* Single tranche to municipality		B KZN436	Dr Nkosazana Dlamini Zuma			
Payment schedule:	* Single tranche to municipality						

The Provincial Treasury hereby publishes transfers to municipalities in terms of Section 29(2)(i) of the Division of Revenue Act, 2023 <u>Vote 4: Economic Development, Tourism and Environmental Affairs</u>

		Name:		ment Strategy Development pl	tegy (Integrated Economic ent plan)		
	Information		Name of Municipality	2023/24 Allocation R'000	2024/25 Allocation R'000	2025/26 Allocation R'000	
Purpose:	* Formulate a developmental vision and	A KZN2000	eThekwini				
	aspirations economic development plan for the local municipality to attain its	Total: Ugu Municipa		-	-	-	
	long term goals	B KZN212 B KZN213	uMdoni uMzumbe				
		B KZN214	uMuziwabantu				
		B KZN216	Ray Nkonyeni				
		C DC21	Ugu District Municipality				
Measurable Outputs:	* Inception Report	Total: uMgungundle			-	-	
	<ul> <li>* Priority Spatial Interventions</li> <li>* Implementation Plan</li> </ul>	B KZN221 B KZN222	uMshwathi uMngeni				
	* M&E Framework	B KZN222 B KZN223	Mpofana				
	* Close-out Report	B KZN224	iMpendle				
		B KZN225	Msunduzi				
		B KZN226	Mkhambathini				
	t Establish a Declaration (1	B KZN227	Richmond				
Monitoring System:	* Establish a Project Steering Committee	C DC22	uMgungundlovu District Municipality				
	<ul> <li>Municipality to complete Grant Expenditure template and submit copy of payment</li> </ul>	Total: uThukela Mu B KZN235	nicipalities Okhahlamba		-		
	certificates	B KZN235 B KZN237	iNkosi Langalibalele				
		B KZN238	Alfred Duma				
		C DC23	uThukela District Municipality				
		Total: uMzinyathi M		1 000	-	•	
		B KZN241	eNdumeni				
		B KZN242 B KZN244	Nquthu				
		B KZN244 B KZN245	uMsinga uMvoti				
		C DC24	uMzinyathi District Municipality	1 000			
Conditions:	* The grant shall solely be used for infrastructure	Total: Amajuba Mur		-	-	-	
	upgrade and the formulation of a	B KZN252	Newcastle				
	Developmental Plan	B KZN253	eMadlangeni				
		B KZN254	Dannhauser				
		C DC25 Total: Zululand Mur	Amajuba District Municipality	1 000		-	
Allocation Criteria:	* The allocation is part of support to	B KZN261	eDumbe	1 000			
	municipalities to unpack in detail interventions	B KZN262	uPhongolo				
	in the longer term and spatially prioritise	B KZN263	AbaQulusi				
	projects	B KZN265	Nongoma				
	* Procurement process is to follow normal	B KZN266	Ulundi				
	open tender processes in line with the PFMA and MFMA	C DC26	Zululand District Municipality				
	PEMA and MEMA	Total: uMkhanyaku B KZN271	uMhlabuyalingana		-	-	
		B KZN272	Jozini				
		B KZN275	Mtubatuba				
		B KZN276	Big Five Hlabisa				
		C DC27 Total: King Cetshwa	uMkhanyakude District Municipality avo Municipalities				
		B KZN281	uMfolozi		-	-	
		B KZN282	uMhlathuze				
Projected Life:	* Current year	B KZN284	uMlalazi				
		B KZN285	Mthonjaneni				
		B KZN286	Nkandla Kina Cataburgus District Musicipality				
		C DC28 Total: iLembe Muni	King Cetshwayo District Municipality cipalities	_	-	-	
MTEF Allocation:		B KZN291	Mandeni	-	-		
	R thousand		KwaDukuza				
2023/2		B KZN293	Ndwedwe				
2024/2		B KZN294	Maphumulo				
2025/2	6	C DC29	iLembe District Municipality				
		Total: Harry Gwala I B KZN433	Greater Kokstad	-	-	-	
		B KZN433	uBuhlebezwe				
Payment schedule:	* Single tranche to municipality	B KZN435	uMzimkhulu				
		B KZN436	Dr Nkosazana Dlamini Zuma				
		C DC43	Harry Gwala District Municipality				
		Unallocated					
		Total		2 000			

The Provincial Treasury hereby publishes transfers to municipalities in terms of Section 29(2)(i) of the Division of Revenue Act, 2023 Vote 4: Economic Development, Tourism and Environmental Affairs

	la fa una etta a	Name:	Bal	ele Game Res	serve	
	<u>Information</u>		Name of Municipality	2023/24 Allocation R'000	2024/25 Allocation R'000	2025/26 Allocation R'000
Purpose:	* Upgrade and refurbisment of existing chalets	A KZN2000	eThekwini			
	and related infrastructure	Total: Ugu Municipa B KZN212	uMdoni	-	-	-
		B KZN213	uMzumbe			
		B KZN214 B KZN216	uMuziwabantu Ray Nkonyeni			
		C DC21	Ugu District Municipality			
Measurable Outputs:	* Enhanced infrastructure and job creation	Total: uMgungundlo			-	
		B KZN221 B KZN222	uMshwathi uMngeni			
			Mpofana			
		B KZN224	iMpendle			
		B KZN225	Msunduzi			
		B KZN226 B KZN227	Mkhambathini Richmond			
Monitoring System:	* Monitor implementation through Project	C DC22	uMgungundlovu District Municipality			
	Advisory Committee meetings, site visits	Total: uThukela Mur				-
	and reports	B KZN235	Okhahlamba			
		B KZN237 B KZN238	iNkosi Langalibalele Alfred Duma			
		B KZN238 C DC23	Alfred Duma uThukela District Municipality			
		Total: uMzinyathi M		-	-	-
		B KZN241	eNdumeni			
		B KZN242 B KZN244	Nguthu			
		B KZN244 B KZN245	uMsinga uMvoti			
		C DC24	uMzinyathi District Municipality			
Conditions:	* Funding will only be utilised for the upgrade	Total: Amajuba Mun		3 000	-	-
	and refurbishment of chalets and related	B KZN252 B KZN253	Newcastle	2 000		
	infrastructure that supports the lodge	B KZN255	eMadlangeni Dannhauser	3 000		
		C DC25	Amajuba District Municipality			
		Total: Zululand Mun		-	-	-
Allocation Criteria:	<ul> <li>Grant funding for the diversification of products; transfer to the municipality</li> </ul>	B KZN261 B KZN262	eDumbe uPhongolo			
	as an implementer	B KZN263	AbaQulusi			
		B KZN265	Nongoma			
		B KZN266 C DC26	Ulundi Zuludan d District Musiciparity			
		Total: uMkhanyakud	Zululand District Municipality le Municipalities	-		
			uMhlabuyalingana			
		B KZN272	Jozini			
			Mtubatuba Big Five Hlabisa			
		C DC27	uMkhanyakude District Municipality			
		Total: King Cetshwa	yo Municipalities	-	-	-
			uMfolozi			
Projected Life:	* Current year	B KZN282 B KZN284	uMhlathuze uMlalazi			
		B KZN285	Mthonjaneni			
		B KZN286	Nkandla			
		C DC28 Total: iLembe Munic	King Cetshwayo District Municipality			
MTEF Allocation:		B KZN291	Mandeni			-
	R thousand	B KZN292	KwaDukuza			
2023/24			Ndwedwe			
2024/25 2025/26		B KZN294 C DC29	Maphumulo iLembe District Municipality			
2020/20		Total: Harry Gwala		-	-	-
		B KZN433	Greater Kokstad			
Devene entre entre devices	* Cinalo trancho		uBuhlebezwe			
Payment schedule:	* Single tranche	B KZN435 B KZN436	uMzimkhulu Dr Nkosazana Dlamini Zuma			
		C DC43	Harry Gwala District Municipality			
		Unallocated	,			
		Total		3 000	-	-

The Provincial Treasury hereby publishes transfers to municipalities in terms of Section 29(2)(i) of the Division of Revenue Act, 2023 <u>Vote 4: Economic Development, Tourism and Environmental Affairs</u>

	la formation	Name:	<u>Mtubatuba</u>	Visitor Inform	ation Centre	9
	Information		Name of Municipality	2023/24 Allocation R'000	2024/25 Allocation R'000	2025/26 Allocation R'000
Purpose:	* Establishment of Mtubatuba Visitor	A KZN2000	eThekwini			
	Information Centre and SMME Facility	Total: Ugu Municipa B KZN212	uMdoni	-	•	•
		B KZN213	uMzumbe			
		B KZN214 B KZN216	uMuziwabantu			
		C DC21	Ray Nkonyeni Ugu District Municipality			
Measurable Outputs:	* Established Visitor Information Centre	Total: uMgungundle		-	-	-
	and SMME Facility and job creation	B KZN221	uMshwathi			
		B KZN222 B KZN223	uMngeni Mpofana			
		B KZN224	iMpendle			
		B KZN225	Msunduzi			
		B KZN226 B KZN227	Mkhambathini			
Monitoring System:	* Monitor implementation through Project	C DC22	Richmond uMgungundlovu District Municipality			
	Advisory Committee Meetings, site visits	Total: uThukela Mu		-	•	-
	and reports	B KZN235	Okhahlamba			
		B KZN237 B KZN238	iNkosi Langalibalele Alfred Duma			
		C DC23	uThukela District Municipality			
		Total: uMzinyathi M		-	•	-
		B KZN241	eNdumeni			
		B KZN242 B KZN244	Nquthu			
		B KZN244 B KZN245	uMsinga uMvoti			
		C DC24	uMzinyathi District Municipality			
Conditions:	* Funding will only be utilised for the	Total: Amajuba Mur		-	-	-
	of Mtubatuba Visitor Information Centre	B KZN252	Newcastle			
	and SMME Facility	B KZN253 B KZN254	eMadlangeni Dannhauser			
		C DC25	Amajuba District Municipality			
		Total: Zululand Mur	•	-		-
Allocation Criteria:	* Grant funding to assist the municipality	B KZN261 B KZN262	eDumbe			
	to carry out its local tourism mandate; transfer to the municipality	B KZN262 B KZN263	uPhongolo AbaQulusi			
	·····	B KZN265	Nongoma			
		B KZN266	Ulundi			
		C DC26 Total: uMkhanyakud	Zululand District Municipality	3 000		
		B KZN271	uMhlabuyalingana	5000		-
		B KZN272	Jozini			
		B KZN275 B KZN276	Mtubatuba Dia Fina Mahina	3 000		
		C DC27	Big Five Hlabisa uMkhanyakude District Municipality			
		Total: King Cetshwa	ayo Municipalities	-		-
		B KZN281	uMfolozi			
Projected Life:	* Current year	B KZN282 B KZN284	uMhlathuze uMlalazi			
		B KZN285	Mthonjaneni			
		B KZN286	Nkandla			
		C DC28	King Cetshwayo District Municipality			
MTEF Allocation:		Total: iLembe Munic B KZN291	Mandeni		•	-
	R thousand		KwaDukuza			
2023/24	_	B KZN293	Ndwedwe			
2024/25 2025/26		B KZN294 C DC29	Maphumulo iLembe District Municipality			
2020/20		Total: Harry Gwala				-
		B KZN433	Greater Kokstad			
Dermont and the	* Cingle transfe	B KZN434	uBuhlebezwe			
Payment schedule:	* Single tranche	B KZN435	uMzimkhulu Dr Nkosazana Dlamini Zuma			
		B KZN436 C DC43	Dr Nkosazana Dlamini Zuma Harry Gwala District Municipality			
		Unallocated	rany onaid District Multicipality			
		Total		3 000	-	-

The Provincial Treasury hereby publishes transfers to municipalities in terms of Section 29(2)(i) of the Division of Revenue Act, 2023 <u>Vote 4: Economic Development, Tourism and Environmental Affairs</u>

	Information -	Name:	Be	ach Developn	nent_	
	Information		Name of Municipality	2023/24 Allocation R'000	2024/25 Allocation R'000	2025/26 Allocation R'000
Purpose:	* Upgrade and refurbisment of beach facilities	A KZN2000	eThekwini			
	to meet international standards as clearly outlined in the EDTEA Beach Tourism Policy	Total: Ugu Municipa B KZN212	uMdoni	2 500	-	•
		B KZN213	uMzumbe			
		B KZN214 B KZN216	uMuziwabantu Ray Nkonyeni			
		C DC21	Ugu District Municipality	2 500		
Measurable Outputs:	* Enhanced infrastructure and job creation	Total: uMgungundlo	ovu Municipalities	-	•	•
	coupled with suitable beaches able to attract both domestic and international	B KZN221 B KZN222	uMshwathi uMngeni			
	standards	B KZN223	Mpofana			
		B KZN224	iMpendle			
		B KZN225 B KZN226	Msunduzi Mkhambathini			
		B KZN227	Richmond			
Monitoring System:	* Monitor implementation through Project	C DC22	uMgungundlovu District Municipality			
	Advisory Committee Meetings, site visits and reports	Total: uThukela Mur B KZN235	<b>nicipalities</b> Okhahlamba			-
	and reports	B KZN235 B KZN237	iNkosi Langalibalele			
		B KZN238	Alfred Duma			
		C DC23	uThukela District Municipality			
		Total: uMzinyathi Mu B KZN241	eNdumeni	-	-	•
		B KZN242	Nquthu			
		B KZN244	uMsinga			
		B KZN245 C DC24	uMvoti uMzinyathi District Municipality			
Conditions:	* Funding will only be utilised for the upgrade	Total: Amajuba Mun				-
	and refurbishment of beach facilities as per	B KZN252	Newcastle			
	EDTEA beach tourism policy that supports the development of beaches	B KZN253 B KZN254	eMadlangeni			
	the development of beaches	B KZN254 C DC25	Dannhauser Amajuba District Municipality			
		Total: Zululand Mun				-
Allocation Criteria:	* Grant funding; transfer to relevant	B KZN261	eDumbe			
	to implement their local tourism mandate and comply with international beach standards	B KZN262 B KZN263	uPhongolo AbaQulusi			
		B KZN265	Nongoma			
		B KZN266 C DC26	Ulundi Zululand District Municipality			
		Total: uMkhanyakud		-	-	-
		B KZN271	uMhlabuyalingana			
		B KZN272 B KZN275	Jozini Mtubatuba			
		B KZN275	Big Five Hlabisa			
		C DC27	uMkhanyakude District Municipality			
		Total: King Cetshwa B KZN281	uyo Municipalities uMfolozi		•	-
		B KZN282	uMhlathuze			
Projected Life:	* Current year	B KZN284	uMlalazi			
		B KZN285 B KZN286	Mthonjaneni Nkandla			
		C DC28	King Cetshwayo District Municipality			
		Total: iLembe Munic	ipalities	-		
MTEF Allocation:	R thousand	B KZN291 B KZN292	Mandeni KwaDukuza			
2023/24	2 500		Ndwedwe			
2024/25		B KZN294	Maphumulo			
2025/26		C DC29 Total: Harry Gwala M	iLembe District Municipality			
		Total: Harry Gwala M B KZN433	Greater Kokstad	-		•
		B KZN434	uBuhlebezwe			
Payment schedule:	* Single tranche		uMzimkhulu			
		B KZN436 C DC43	Dr Nkosazana Dlamini Zuma Harry Gwala District Municipality			
		Unallocated				
		Total		2 500	-	-

The Provincial Treasury hereby publishes transfers to municipalities in terms of Section 29(2)(i) of the Division of Revenue Act, 2023

		Name:	Greenest	Municipality C	Competition	
	<u>Information</u>		Name of Municipality	2023/24 Allocation R'000	2024/25 Allocation R'000	2025/26 Allocation R'000
Purpose:	* To support climate change adaptation and	A KZN2000	eThekwini			
	mitigation initiatives at local government level	Total: Ugu Municipa	lities	-	-	
		B KZN212	uMdoni	-		
		B KZN213 B KZN214	uMzumbe uMuziwabantu			
		B KZN216	Ray Nkonyeni			
		C DC21	Ugu District Municipality			
Measurable Outputs:	<ul> <li>Climate change resilience programmes. Land cleared of waste, alien plants, jobs created</li> </ul>	Total: uMgungundlo B KZN221	ovu Municipalities uMshwathi	-	-	-
	using EPW Principles. Including measure to	B KZN222	uMngeni			
	combact land degradation	B KZN223	Mpofana			
		B KZN224	iMpendle			
		B KZN225 B KZN226	Msunduzi Mkhambathini			
		B KZN220	Richmond			
Monitoring System:	* A memorandum of agreement is entered into	C DC22	uMgungundlovu District Municipality			
	between EDTEA and the participating	Total: uThukela Mur	nicipalities	-	-	
	municipalities with clear reporting timelines and consequences for breach of contract	B KZN235	Okhahlamba			
		B KZN237 B KZN238	iNkosi Langalibalele			
		C DC23	Alfred Duma uThukela District Municipality			
		Total: uMzinyathi M		-	-	-
		B KZN241	eNdumeni			
		B KZN242	Nquthu			
		B KZN244 B KZN245	uMsinga			
		B KZN245 C DC24	uMvoti uMzinyathi District Municipality			
Conditions:	* Support given to municipalities who participated	Total: Amajuba Mun			-	-
sonanons.	and won during the Greenest Municipality	B KZN252	Newcastle			
	Competititon	B KZN253	eMadlangeni			
		B KZN254	Dannhauser			
		C DC25	Amajuba District Municipality			
Allocation Criteria:	* Focus on 3 Municipalities - Ugu, KwaDukuza	Total: Zululand Mun B KZN261	eDumbe	-	-	
	and Endumeni but other winners may be	B KZN262	uPhongolo			
	considered in the 2023/24 financial year. Follow	B KZN263	AbaQulusi			
	up projects on the Transformative River Management Programme (TRMP) at Ugu and	B KZN265 B KZN266	Nongoma			
	KwaDukuza	B KZN266 C DC26	Ulundi Zululand District Municipality			
		Total: uMkhanyakud		-	-	-
		B KZN271	uMhlabuyalingana			
		B KZN272	Jozini			
		B KZN275 B KZN276	Mtubatuba Big Five Hlabisa			
		C DC27	uMkhanyakude District Municipality			
		Total: King Cetshwa		-	-	
		B KZN281	uMfolozi			
Projected Life:	* Current year	B KZN282 B KZN284	uMhlathuze uMlalazi			
Projected Life:	Guirellit year	B KZN284 B KZN285	uMlalazi Mthonjaneni			
		B KZN286	Nkandla			
		C DC28	King Cetshwayo District Municipality			
		Total: iLembe Munic			-	
MTEF Allocation:	R thousand	B KZN291 B KZN292	Mandeni KwaDukuza			
2023/24		B KZN292 B KZN293	Ndwedwe			
2024/25	5	B KZN294	Maphumulo			
2025/26	5	C DC29	iLembe District Municipality			
		Total: Harry Gwala			-	
		B KZN433 B KZN434	Greater Kokstad			
Payment schedule:	* Single tranche	B KZN434 B KZN435	uBuhlebezwe uMzimkhulu			
	<u> </u>	B KZN435	Dr Nkosazana Dlamini Zuma			
		C DC43	Harry Gwala District Municipality			
		Unallocated		5 500		
		Total		5 500	-	-

Г

#### PROVINCIAL GAZETTE TRANSFER OF FUNDS TO MUNICIPALITIES

The Provincial Treasury hereby publishes transfers to municipalities in terms of Section 29(2)(i) of the Division of Revenue Act, 2023

ר ר

		Name:	Informa	I Trader Infras	structure	
	Information		Name of Municipality	2023/24 Allocation R'000	2024/25 Allocation R'000	2025/26 Allocation R'000
Purpose:	* For development of informal trader stalls,	A KZN2000	eThekwini			
	ablution and other facilities for informal traders	Total: Ugu Municipa		2 000	•	
	traders	B KZN212 B KZN213	uMdoni uMzumbe	2 000		
		B KZN214	uMuziwabantu			
		B KZN216	Ray Nkonyeni			
		C DC21	Ugu District Municipality			
Measurable Outputs:	* Number of RLED employment supporting	Total: uMgungundle		2 300		
	interventions	B KZN221	uMshwathi			
		B KZN222	uMngeni	1 400		
		B KZN223 B KZN224	Mpofana iMpendle	900		
		B KZN225	Msunduzi	500		
		B KZN226	Mkhambathini			
		B KZN227	Richmond			
Monitoring System:	* Project Management Committees	C DC22	uMgungundlovu District Municipality			
	* Project Steering Committees	Total: uThukela Mu		-		
	* Spot checks and site visits	B KZN235	Okhahlamba			
	* Monthly reporting	B KZN237	iNkosi Langalibalele			
	* Transfer contract	B KZN238	Alfred Duma			
		C DC23	uThukela District Municipality			
		Total: uMzinyathi M		-		
		B KZN241 B KZN242	eNdumeni			
		B KZN242 B KZN244	Nquthu uMsinga			
		B KZN245	uMvoti			
		C DC24	uMzinyathi District Municipality			
Conditions:	* As per transfer contract	Total: Amajuba Mur		-		
<u>onalions.</u>	·	B KZN252	Newcastle			
		B KZN253	eMadlangeni			
		B KZN254	Dannhauser			
		C DC25	Amajuba District Municipality			
		Total: Zululand Mur		-	•	
Allocation Criteria:	* Stall allocation as per Municipal Informal	B KZN261	eDumbe			
	Economy Policy and related allocation and	B KZN262	uPhongolo			
	tariff criteria	B KZN263 B KZN265	AbaQulusi Nongoma			
		B KZN266	Ulundi			
		C DC26	Zululand District Municipality			
		Total: uMkhanyaku		-		
		B KZN271	uMhlabuyalingana			
		B KZN272	Jozini			
		B KZN275	Mtubatuba			
		B KZN276	Big Five Hlabisa			
		C DC27	uMkhanyakude District Municipality	1 000		
		Total: King Cetshwa B KZN281	uMfolozi	1 000	•	
		B KZN282	uMhlathuze			
Projected Life:	* Current year	B KZN284	uMlalazi	1 000		
		B KZN285	Mthonjaneni			
		B KZN286	Nkandla			
		C DC28	King Cetshwayo District Municipality			
		Total: iLembe Muni	cipalities	-	-	
MTEF Allocation:		B KZN291	Mandeni			
	R thousand		KwaDukuza			
2023/2 2024/2		B KZN293	Ndwedwe			
2024/2 2025/2		B KZN294 C DC29	Maphumulo			
2025/2		C DC29 Total: Harry Gwala I	iLembe District Municipality	_		
		B KZN433	Greater Kokstad		•	
		B KZN433	uBuhlebezwe			
Payment schedule:	* Once off transfers or tranches as per	B KZN435	uMzimkhulu			
	transfer contract	B KZN436	Dr Nkosazana Dlamini Zuma			
		C DC43	Harry Gwala District Municipality			
		Unallocated				
		Total		5 300		

#### PROVINCIAL GAZETTE TRANSFER OF FUNDS TO MUNICIPALITIES

The Provincial Treasury hereby publishes transfers to municipalities in terms of Section 29(2)(i) of the Division of Revenue Act, 2023

		Name:	<u>Rehabilitatior</u>	n of Nelson Str	of Nelson Street SMME Unit			
	<u>Information</u>		Name of Municipality	2023/24 Allocation R'000	2024/25 Allocation R'000	2025/26 Allocation R'000		
	* To renovate and provide adequate services							
	and ablution facilities for informal traders that operate from the Old Stables in Richmond							
Purpose:		A KZN2000	eThekwini					
		Total: Ugu Municipa B KZN212	uMdoni					
		B KZN213	uMzumbe					
		B KZN214 B KZN216	uMuziwabantu Ray Nkonyeni					
		C DC21	Ugu District Municipality					
Measurable Outputs:	<ul> <li>Number of RLED employment supporting</li> </ul>							
	interventions	Total: uMgungundle B KZN221	uMshwathi	500		· · · ·		
		B KZN222	uMngeni					
		B KZN223	Mpofana					
		B KZN224	iMpendle					
		B KZN225 B KZN226	Msunduzi Mkhambathini					
		B KZN226 B KZN227	Richmond	500				
Monitoring System:	* Project Management Committees	C DC22	uMgungundlovu District Municipality					
	Project Steering Committees	Total: uThukela Mu		-	-			
	Spot checks and site visits	B KZN235	Okhahlamba					
	Monthly reporting Transfer contract	B KZN237 B KZN238	iNkosi Langalibalele Alfred Duma					
		C DC23	uThukela District Municipality					
		Total: uMzinyathi M		-	-			
		B KZN241	eNdumeni					
		B KZN242	Nquthu					
		B KZN244 B KZN245	uMsinga uMvoti					
		C DC24	uMzinyathi District Municipality					
Conditions:	* As per transfer contract	Total: Amajuba Mur		-	-			
		B KZN252	Newcastle					
		B KZN253	eMadlangeni					
		B KZN254 C DC25	Dannhauser Amajuba District Municipality					
		Total: Zululand Mur		-	-			
Allocation Criteria:	* Stall allocation as per Municipal Informal							
	Economy Policy and related allocation and tariff criteria	B KZN261	eDumbe					
		B KZN262	uPhongolo					
		B KZN263 B KZN265	AbaQulusi					
		B KZN265 B KZN266	Nongoma Ulundi					
		C DC26	Zululand District Municipality					
		Total: uMkhanyaku		-	-			
		B KZN271	uMhlabuyalingana					
		B KZN272 B KZN275	Jozini Mtubatuba					
		B KZN276	Big Five Hlabisa					
		C DC27	uMkhanyakude District Municipality					
		Total: King Cetshwa B KZN281	ayo Municipalities uMfolozi	-	-			
		B KZN281 B KZN282	uMfolozi uMhlathuze					
Projected Life:	* Current year	B KZN284	uMlalazi					
		B KZN285	Mthonjaneni					
		B KZN286	Nkandla					
		C DC28 Total: iLembe Muni	King Cetshwayo District Municipality					
MTEF Allocation:		B KZN291	Mandeni					
	R thousand	B KZN292	KwaDukuza					
2023/24		B KZN293	Ndwedwe					
2024/25 2025/26		B KZN294 C DC29	Maphumulo iLembe District Municipality					
2023/20		Total: Harry Gwala		<u> </u>	-			
		B KZN433	Greater Kokstad					
		B KZN434	uBuhlebezwe					
Payment schedule:	* Once off transfers or tranches as per	B KZN435	uMzimkhulu					
	transfer contract	B KZN436 C DC43	Dr Nkosazana Dlamini Zuma					
		C DC43 Unallocated	Harry Gwala District Municipality					

The Provincial Treasury hereby publishes transfers to municipalities in terms of Section 29(2)(i) of the Division of Revenue Act, 2023

Vote 8: Human Settlements

		N	ame:	Operational Co	<b>Operational Costs - Accredite</b>				
	Information			Name of Municipality	2023/24 Allocation R'000	2024/25 Allocation R'000	2025/26 Allocation R'000		
Purpose:	* To provide compensation to accredited	Α	KZN2000	eThekwini	14 172	14 172	14 172		
	municipalities for operation costs		Jgu Municip KZN212	ulities uMdoni	2 214	2 214	2 214		
		B	KZN212 KZN213	uMzumbe					
		В	KZN214	uMuziwabantu					
		BC	KZN216 DC21	Ray Nkonyeni Ugu District Municipality	2 214	2 214	2 214		
Measurable Outputs:	* The measurable outputs are stipulated in the			lovu Municipalities	4 429	4 429	4 429		
	protocol agreement between the department	в	KZN221	uMshwathi					
	and the municipalities	B	KZN222	uMngeni					
		В	KZN223 KZN224	Mpofana iMpendle					
		В	KZN225	Msunduzi	4 429	4 429	4 429		
		В	KZN226	Mkhambathini					
Monitoring System:	* Quarterly performance reports and review	B C	KZN227 DC22	Richmond uMgungundlovu District Municipality					
Monitoring System.	meetings with the municipalities				4 770	4 770	4 770		
	<b>u</b>	B	KZN235	Okhahlamba	1 772	1 772	1 772		
		в	KZN237	iNkosi Langalibalele					
		В	KZN238	Alfred Duma	1 772	1 772	1 772		
		C Total: u	DC23 Mzinyathi M	uThukela District Municipality Municipalities					
		B	KZN241	eNdumeni		-			
		В	KZN242	Nquthu					
		В	KZN244	uMsinga					
		B C	KZN245 DC24	uMvoti uMzinyathi District Municipality					
	* Department to enter into a bilateral	ľ	0021	an England Blank manispancy					
Conditions:	agreement with the municipality before		Amajuba Mu		15 501	15 501	15 501		
	transfer of funds * Funds to be utilised for the purpose	В	KZN252	Newcastle	15 501	15 501	15 501		
	stipulated in the agreement	B B	KZN253 KZN254	eMadlangeni Dannhauser					
		С	DC25	Amajuba District Municipality					
		1 1	ululand Mu		-	-	-		
Allocation Criteria:	<ul> <li>Municipalities must be accredited; and</li> <li>Approval of business plans by the MEC for</li> </ul>	B	KZN261 KZN262	eDumbe uPhongolo					
	Human Settlements	В	KZN262	AbaQulusi					
		в	KZN265	Nongoma					
		В	KZN266	Ulundi					
		C Total: u	DC26 Mkhanvaki	Zululand District Municipality Ide Municipalities	-	-			
		B	KZN271	uMhlabuyalingana					
		В	KZN272	Jozini					
		B B	KZN275 KZN276	Mtubatuba Big Five Hlabisa					
		C	DC27	uMkhanyakude District Municipality					
		Total: H		ayo Municipalities	4 429	4 429	4 429		
		В	KZN281	uMfolozi	1.100				
Projected Life:	* 3 Years	B	KZN282 KZN284	uMhlathuze uMlalazi	4 429	4 429	4 429		
		В	KZN285	Mthonjaneni					
		В	KZN286	Nkandla					
		C Tatali il	DC28	King Cetshwayo District Municipality	4 774	4 770			
MTEF Allocation:		B	Lembe Mun KZN291	Mandeni	1 772	1 772	1 772		
	R thousand	в	KZN292	KwaDukuza	1 772	1 772	1 772		
2023/2		в	KZN293	Ndwedwe					
2024/2 2025/2		B C	KZN294 DC29	Maphumulo iLembe District Municipality					
2025/2	44 289			ILembe District Municipality Municipalities	-				
		B	KZN433	Greater Kokstad			-		
-		в	KZN434	uBuhlebezwe					
Payment schedule:	* Quarterly	B	KZN435	uMzimkhulu Dr Nkosazana Dlamini Zuma					
		B C	KZN436 DC43	Dr Nkosazana Dlamini Zuma Harry Gwala District Municipality					
		Unallo							
		Total			44 289	44 289	44 289		

### PROVINCIAL GAZETTE

#### PUBLISHING OF PLANNED EXPENDITURE FOR ACCREDITED MUNICIPALITIES

The Provincial Treasury hereby publishes transfers to municipalities in terms of Section 29(2)(i) of the Division of Revenue Act, 2023

Vote 8: Human Settlements

laterary stars		Name:	Community Residential Units (CRU)			
	<u>Information</u>		Name of Municipality	2023/24 Allocation R'000	2024/25 Allocation R'000	2025/26 Allocation R'000
Purpose:	* To facilitate the provision of secure, stable	A KZN2000	eThekwini	50 000	80 350	80 350
	rental tenure for the lowest income who are not able to be accommodated in a formal private	Total: Ugu Municip B KZN212	alities uMdoni	-		-
	private rental and social housing market	B KZN212 B KZN213	uMzumbe			
		B KZN214	uMuziwabantu			
		B KZN216	Ray Nkonyeni			
Measurable Outputs:	* Number of the hostel units upgraded	C DC21 Total: uMgungundl	Ugu District Municipality			
measurable Outputs.	Number of the noster units upgraded	B KZN221	uMshwathi	-	-	-
		B KZN222	uMngeni			
		B KZN223	Mpofana			
		B KZN224	iMpendle			
		B KZN225	Msunduzi			
		B KZN226	Mkhambathini			
Manitaring Customs	* Memorandum of Agreement between the	B KZN227 C DC22	Richmond			
Monitoring System:	department and the Metro with clear	C DC22 Total: uThukela Mu	uMgungundlovu District Municipality Inicipalities	-	-	-
	deliverables timeframes;	B KZN235	Okhahlamba			
	* Monthly performance reports by the	B KZN237	iNkosi Langalibalele			
	Metro and	B KZN238	Alfred Duma			
	* Monthly meetings with the Metro	C DC23 Total: uMzinyathi N	uThukela District Municipality			
		B KZN241	eNdumeni		-	-
		B KZN242	Nguthu			
		B KZN244	uMsinga			
		B KZN245	uMvoti			
0	* Desertment to enter into a bilateral according	C DC24	uMzinyathi District Municipality			
Conditions:	<ul> <li>Department to enter into a bilateral agreement with the Metro before transfer of funds; and</li> </ul>	Total: Amajuba Mu B KZN252	Newcastle			-
	* Funds to be utilised for the purposes stipulated	B KZN252	eMadlangeni			
	in the agreement	B KZN254	Dannhauser			
		C DC25	Amajuba District Municipality			
		Total: Zululand Mu		-	-	-
Allocation Criteria:	<ul> <li>Metro must have an existing CRU (Community Residential Unit)/Hostel that has</li> </ul>	B KZN261 B KZN262	eDumbe uPhongolo			
	not been currently converted into family units; and	B KZN263	AbaQulusi			
	* Approval of business plan by the MEC for Human	B KZN265	Nongoma			
	Settlements	B KZN266	Ulundi			
		C DC26 Total: uMkhanyaku	Zululand District Municipality			
		B KZN271	uMhlabuyalingana			
		B KZN272	Jozini			
		B KZN275	Mtubatuba			
		B KZN276 C DC27	Big Five Hlabisa uMkhanyakude District Municipality			
		Total: King Cetshw		-	-	-
		B KZN281	uMfolozi			
		B KZN282	uMhlathuze			
Projected Life:	* 20 Years	B KZN284	uMlalazi			
		B KZN285 B KZN286	Mthonjaneni Nkandla			
		C DC28	King Cetshwayo District Municipality			
		Total: iLembe Muni	icipalities	-	-	-
MTEF Allocation:		B KZN291	Mandeni	1 T	Т	
2023/2	R thousand 4 50 000	B KZN292 B KZN293	KwaDukuza Ndwedwe			
2023/2 2024/2		B KZN293 B KZN294	Ndwedwe Maphumulo			
2024/2		C DC29	iLembe District Municipality			
		Total: Harry Gwala		-		-
		B KZN433	Greater Kokstad			
<b>D</b>	* Des development and see see	B KZN434	uBuhlebezwe			
Payment schedule:	* Per development programme	B KZN435	uMzimkhulu			
		B KZN436 C DC43	Dr Nkosazana Dlamini Zuma Harry Gwala District Municipality			
		Unallocated	nany owala bising wonicipality			
				1		

#### KWAZULU-NATAL PROVINCIAL GAZETTE TRANSFER OF FUNDS TO MUNICIPALITIES

Information		Name:	Maintenan	ce Grants - Sp	e Grants - Sport Facilities		
	Information		Name of Municipality	2023/24 Allocation R'000	2024/25 Allocation R'000	2025/26 Allocation R'000	
Purpose:	* Utilisation and maintenance of sport and recreation	A KZN2000	eThekwini				
	facilities	Total: Ugu Municipa		-	-	-	
		B KZN212	uMdoni				
		B KZN213 B KZN214	uMzumbe uMuziwabantu				
		B KZN214	Ray Nkonyeni				
		C DC21	Ugu District Municipality				
		Total: uMgungundl		-	-	-	
		B KZN221	uMshwathi				
		B KZN222	uMngeni				
	• Martin Anna and the second contract of a second condition.	B KZN223	Mpofana				
Measurable Outputs:	<ul> <li>Maintenance and job creation at sport and recreation facilities</li> </ul>	B KZN224 B KZN225	iMpendle Msunduzi				
	* Caretakers employed through Voted funds	B KZN225	Mkhambathini				
		B KZN227	Richmond				
		C DC22	uMgungundlovu District Municipality				
		Total: uThukela Mu	nicipalities		-	1 030	
		B KZN235	Okhahlamba				
		B KZN237	iNkosi Langalibalele				
		B KZN238 C DC23	Alfred Duma			1 030	
		C DC23 Total: uMzinyathi M	uThukela District Municipality	415			
		B KZN241	eNdumeni	415	-	•	
		B KZN242	Nauthu				
		B KZN244	uMsinga				
Monitoring System:	* Monthly monitoring reports provided by municipality	B KZN245	uMvoti	415			
	<ul> <li>Quarterly meeting held with municipality</li> </ul>	C DC24	uMzinyathi District Municipality				
	* Constant checks performed by departmental	Total: Amajuba Mu	nicipalities	-	-	•	
•	officials on progress	B KZN252	Newcastle				
	* Submission of sustainability plan by municipalities	B KZN253 B KZN254	eMadlangeni Dannhauser				
		C DC25	Amajuba District Municipality				
		Total: Zululand Mu			415	415	
		B KZN261	eDumbe		415	413	
		B KZN262	uPhongolo				
		B KZN263	AbaQulusi		415	415	
		B KZN265	Nongoma				
-		B KZN266	Ulundi				
Conditions:	* Signing of MOA which outlines milestone to be achieved	C DC26	Zululand District Municipality				
	<ul> <li>Subject to the municipality agreeing to the facility</li> <li>Subject to the municipality providing the land for the</li> </ul>	Total: uMkhanyaku B KZN271	uMhlabuyalingana	415	-		
	construction of the facility	B KZN271 B KZN272	Jozini				
	<ul> <li>* Subject to the municipality taking ownership of the</li> </ul>	B KZN275	Mtubatuba	415			
	facility, including maintenance	B KZN276	Big Five Hlabisa				
Allocation Criteria:	* Signing of the MOA which outlines all the milestone	C DC27	uMkhanyakude District Municipality				
	that must be achieved	Total: King Cetshw		1 030	1 030	-	
	* Subject to the municipality agreeing to the facility	B KZN281	uMfolozi	1 030	1 030		
	<ul> <li>Subject to the municipality providing the land for the construction of the facility.</li> </ul>	B KZN282	uMhlathuze				
	construction of the facility * Subject to the municipality taking ownership of the	<ul> <li>B KZN284</li> <li>B KZN285</li> </ul>	uMlalazi Mthonianeni				
	facility, including maintenance	B KZN285 B KZN286	Nkandla				
		C DC28	King Cetshwayo District Municipality				
		Total: iLembe Muni	cipalities	-	-	-	
Projected Life:	* Current MTEF	B KZN291	Mandeni				
		B KZN292	KwaDukuza				
		B KZN293	Ndwedwe				
		B KZN294 C DC29	Maphumulo iLembe District Municipality				
		Total: Harry Gwala			1 030	1 030	
MTEF Allocation:		B KZN433	Greater Kokstad	· · ·	1 030	1030	
	R Thousand	B KZN434	uBuhlebezwe				
2023/2		B KZN435	uMzimkhulu		1 030	1 030	
2024/2		B KZN436	Dr Nkosazana Dlamini Zuma				
2025/2	26 2 475	C DC43	Harry Gwala District Municipality				
		Unallocated					
Payment schedule:	* Payments are made based on milestones achieved	Total		1 860	2 475	2 47	

2025/26 Allocation R'000

#### KWAZULU-NATAL PROVINCIAL GAZETTE TRANSFER OF FUNDS TO MUNICIPALITIES

# The Provincial Treasury hereby publishes transfers to municipalities in terms of Section 29(2)(i) of the Division of Revenue Act, 2023

Vote 10: DEPARTMENT OF SPORT, ARTS AND CULTURE Name: Infrastructure - Sport and Recreation Infrastructure Information 2023/24 Allocation R'000 2024/25 Allocation R'000 Name of Municipality New/renovated/upgraded/resourced community/school KZN2000 eThekwini Purpose: Total: Ugu Municipalities B KZN212 uMo and recreation facilities uMdoni В KZN213 uMzumbe KZN214 KZN216 uMuziwabantu Ray Nkonyeni B B Ugu District Municipality ovu Municipalities С DC21 Tota Mgungung uMshwathi uMngeni Mpofana iMpendle B B B B B KZN221 KZN222 \* Sport and recreation facilities constructed (completed in communities) \* Sport Development Centres/Programmes supported Measurable Outputs: KZN223 KZN224 KZN225 KZN226 Msunduzi Mkhambathini

		B KZN226	Mkhambathini			
		B KZN227	Richmond			
		C DC22	uMgungundlovu District Municipality			
		Total: uThukela N		10 097	10 794	11 030
		B KZN235	Okhahlamba			
		B KZN237	iNkosi Langalibalele			
		B KZN238	Alfred Duma	10 097	10 794	11 030
		C DC23	uThukela District Municipality			
Monitoring System:	* Monthly monitoring reports provided by municipalities	Total: uMzinyathi	Municipalities	-	-	
	<ul> <li>Quarterly meeting held with municipality</li> </ul>	B KZN241	eNdumeni			
	* Regular site inspections by departmental officials	B KZN242	Nguthu			
	* Submission of sustainability plan by municipalities	B KZN244	uMsinga			
	on completion of the project	B KZN245	uMvoti		-	
		C DC24	uMzinyathi District Municipality			
		Total: Amajuba M		11 938	20 000	10 000
		B KZN252	Newcastle	11 938	20 000	10 000
		B KZN253	eMadlangeni	11000	20 000	10 000
		B KZN254	Dannhauser			
		C DC25	Amajuba District Municipality			
			, , ,	0.500	10 794	10.110
		Total: Zululand M		8 500	10 /94	13 112
	* O'	B KZN261	eDumbe			
Conditions:	* Signing MOA which outlines all milestone to be achieved		uPhongolo		10 794	13 112
	* Subject to the municipality agreeing to the facility	B KZN263	AbaQulusi	8 500		
	* Subject to the municipality providing the land for the	B KZN265	Nongoma			
	construction of the facility	B KZN266	Ulundi			
	* Subject to the municipality taking ownership of the	C DC26	Zululand District Municipality			
	facility, including maintenance	Total: uMkhanyal	ude Municipalities	-	-	
Allocation Criteria:	* Signing of MOA which outlines all milestones	B KZN271	uMhlabuyalingana			
	that must be achieved	B KZN272	Jozini			
	* Subject to the municipality agreeing to the facility	B KZN275	Mtubatuba			
	<ul> <li>Subject to the municipality providing the land</li> </ul>	B KZN276	Big Five Hlabisa			
	for the construction	C DC27	uMkhanyakude District Municipality			
	* Subject to the municipality taking ownership of the		wayo Municipalities			9 550
	facility, including maintenance	B KZN281	uMfolozi			0.000
	radinty, morearing maintenance	B KZN282	uMblathuze			9 550
Projected Life	* Current MTEF	B KZN284	uMlalazi			5 330
Flojected Life	Current WITER					
		B KZN285	Mthonjaneni			
		B KZN286	Nkandla			
		C DC28	King Cetshwayo District Municipality			
		Total: iLembe Mu		-	-	-
MTEF Allocation:		B KZN291	Mandeni			
	R Thousand		KwaDukuza			
2023/2		B KZN293	Ndwedwe			
2024/2	25 41 588	B KZN294	Maphumulo			
2025/2	26 43 692	C DC29	iLembe District Municipality			
		Total: Harry Gwal	a Municipalities	10 097	-	
		B KZN433	Greater Kokstad			
Payment schedule:	* Payments are made, based on milestone achieved or	B KZN434	uBuhlebezwe			
	progress delivered as per the programme	B KZN435	uMzimkhulu	10 097		
		B KZN436	Dr Nkosazana Dlamini Zuma			
		C DC43	Harry Gwala District Municipality			
		Unallocated	many Swala District municipality			
		Total		40 632	41 588	43 692

		Name:	Operational costs of art centres				
	<u>Information</u>		Name of Municipality	2023/24 Allocation R'000	2024/25 Allocation R'000	2025/26 Allocation R'000	
Purpose:	* To provide funding for the operational cost of	A KZN2000	eThekwini				
	Indonsa Art Centre	Total: Ugu Municipa B KZN212	ulities uMdoni	-	-	-	
		B KZN213	uMzumbe				
		B KZN214	uMuziwabantu				
		B KZN216 C DC21	Ray Nkonyeni Ugu District Municipality				
Measurable Outputs:	* Fully operational art centre	Total: uMgungundlo		-	-		
		B KZN221	uMshwathi				
	* Processing and payment of subsidy finalised	B KZN222	uMngeni				
	by end of financial year	B KZN223	Mpofana				
		B KZN224 B KZN225	iMpendle Msunduzi				
		B KZN226	Mkhambathini				
		B KZN227	Richmond				
Monitoring System:	* Monitoring in accordance with signed MOA	C DC22	uMgungundlovu District Municipality				
		Total: uThukela Mur		· · ·	-	•	
		B KZN235 B KZN237	Okhahlamba iNkosi Langalibalele			-	
		B KZN237 B KZN238	Alfred Duma				
		C DC23	uThukela District Municipality				
		Total: uMzinyathi M		-	-	-	
		B KZN241	eNdumeni				
		B KZN242	Nquthu				
		B KZN244 B KZN245	uMsinga uMvoti				
		C DC24	uMzinyathi District Municipality				
Conditions:	<ul> <li>* Subject to approved budget</li> </ul>	Total: Amajuba Mun		-	-	-	
	<ul> <li>* Subject to signed MOA with district</li> </ul>	B KZN252	Newcastle				
	municipality	B KZN253	eMadlangeni				
		B KZN254 C DC25	Dannhauser Amajuba District Municipality				
		Total: Zululand Mun		1 911	1 911	1 911	
Allocation Criteria:		B KZN261	eDumbe				
		B KZN262	uPhongolo				
		B KZN263	AbaQulusi				
		B KZN265 B KZN266	Nongoma Ulundi				
		C DC26	Zululand District Municipality	1 911	1 911	1 911	
		Total: uMkhanyakud		-	-	-	
		B KZN271	uMhlabuyalingana				
1		B KZN272	Jozini				
		B KZN275 B KZN276	Mtubatuba Dia Fina Illahina				
		C DC27	Big Five Hlabisa uMkhanyakude District Municipality				
		Total: King Cetshwa		-			
		B KZN281	uMfolozi				
Decident of Lifes	* Current MTEE	B KZN282	uMhlathuze				
Projected Life:	* Current MTEF	B KZN284 B KZN285	uMlalazi Mthonjaneni				
		B KZN286	Nkandla				
		C DC28	King Cetshwayo District Municipality				
		Total: iLembe Munic				-	
MTEF Allocation:	D the second	B KZN291 B KZN292	Mandeni Kwe Dulume				
	R thousand	B KZN292 B KZN293	KwaDukuza Ndwedwe				
		B KZN294	Maphumulo				
2023/		C DC29	iLembe District Municipality				
2024/		Total: Harry Gwala		-	-	-	
2025/	26 1 911	B KZN433	Greater Kokstad				
Payment schedule:	* In terms of agreement	B KZN434 B KZN435	uBuhlebezwe uMzimkhulu				
ayment schedule.	in terms of agreement	B KZN435	Dr Nkosazana Dlamini Zuma				
		C DC43	Harry Gwala District Municipality				
		Unallocated					
		Total		1 911	1 911	1 911	

			Name:	M	useum subsid	ies	
	Information			Name of Municipality	2023/24 Allocation R'000	2024/25 Allocation R'000	2025/26 Allocation R'000
Purpose:	* To provide financial support to municipalities	5 A	KZN2000	eThekwini	6 615	6 906	7 215
	with a focus on:		tal: Ugu Municipa		476	497	519
	* Development of museums	В	KZN212	uMdoni			
	<ul> <li>Care and preservation of cultural</li> </ul>	В	KZN213	uMzumbe			
	heritage	B	KZN214 KZN216	uMuziwabantu Dau Nikatuani	476	497	510
		C	DC21	Ray Nkonyeni Ugu District Municipality	470	497	519
Measurable Outputs:	* Processing and payment of subsidies			ovu Municipalities	1 069	1 116	1 167
	finalised by the end of financial year	в	KZN221	uMshwathi			
	* Staffing	в	KZN222	uMngeni	249	260	272
	* Operational	В	KZN223	Mpofana	249	260	272
		В	KZN224	iMpendle			
		В	KZN225	Msunduzi	571	596	623
		В	KZN226	Mkhambathini			
Monitoring System		B C	KZN227 DC22	Richmond			
Monitoring System:	* Reports submitted		DC22 tal: uThukela Mu	uMgungundlovu District Municipality	974	1 017	1 063
	* Signed MOA	в	KZN235	Okhahlamba	249	260	272
	* Quarterly financial reporting	В	KZN235 KZN237	iNkosi Langalibalele	476	497	519
	by local municipalities	в	KZN238	Alfred Duma	249	260	272
	* Close-out report	с	DC23	uThukela District Municipality			
	* Monitoring meetings	To	tal: uMzinyathi M	unicipalities	820	856	895
	with the municipalities	В	KZN241	eNdumeni	571	596	623
		В	KZN242	Nquthu			
		В	KZN244	uMsinga			
		B	KZN245 DC24	uMvoti uMzinyathi District Municipality	249	260	272
Conditions:	* Subject to approved budget		tal: Amajuba Mur		476	497	519
conditions.	* Subject to signed MOA with local	в	KZN252	Newcastle	476	497	519
	municipality	в	KZN252	eMadlangeni	410	457	515
		В	KZN254	Dannhauser			
		с	DC25	Amajuba District Municipality			
		To	tal: Zululand Mur	nicipalities	249	260	272
Allocation Criteria:	* Allocated by project need and cost	В	KZN261	eDumbe			
		В	KZN262	uPhongolo			
		В	KZN263	AbaQulusi	249	260	272
		B	KZN265 KZN266	Nongoma Ulundi			
		C	DC26	Zululand District Municipality			
				de Municipalities		-	-
		в	KZN271	uMhlabuyalingana			
		в	KZN272	Jozini			
		В	KZN275	Mtubatuba			
		В	KZN276	Big Five Hlabisa			
		С	DC27	uMkhanyakude District Municipality			
		To	tal: King Cetshwa KZN281	ayo Municipalities uMfolozi	1 292	1 349	1 410
		В	KZN282	uMhlathuze	249	260	272
Projected Life:	* Current MTEF	в	KZN282	uMlalazi	1 043	1 089	1 138
	-	в	KZN285	Mthonjaneni		. 500	. 100
		в	KZN286	Nkandla			
		С	DC28	King Cetshwayo District Municipality			
			tal: iLembe Muni		249	260	275
MTEF Allocation:		в	KZN291	Mandeni	1		
	R thousan		KZN292	KwaDukuza	249	260	275
		В	KZN293	Ndwedwe			
2023	12 220	B C	KZN294 DC29	Maphumulo iLembe District Municipality			
2023			DC29 tal: Harry Gwala I		<u>├</u>		
2025			KZN433	Greater Kokstad		-	
2020		в	KZN434	uBuhlebezwe			
Payment schedule:	* In terms of agreements	в	KZN435	uMzimkhulu			
		в	KZN436	Dr Nkosazana Dlamini Zuma			
		С	DC43	Harry Gwala District Municipality			
		Ur	nallocated				
		T	otal		12 220	12 758	13 335

Information		Name:	Provincialisation of libraries				
	Information		Name of Municipality	2023/24 Allocation R'000	2024/25 Allocation R'000	2025/26 Allocation R'000	
Purpose:	* To begin addressing the constitutional mandate	A KZN2000	eThekwini	59 888	62 523	65 324	
	whereby public libraries are an exclusive provincial	Total: Ugu Municipa		21 054	21 980	23 976	
	competency. The funding will be for the provision of library services within municipalities	B KZN212 B KZN213	uMdoni uMzumbe	7 655	7 992	8 717	
		B KZN214	uMuziwabantu	981	1 024	1 117	
		B KZN216	Ray Nkonyeni	12 418	12 964	14 142	
Measurable Outputs:	* No we have a formation and the formation of the	C DC21	Ugu District Municipality				
Measurable Outputs:	<ul> <li>Number of municipalities provided with funding to provide library services within community libraries</li> </ul>	Total: uMgungundlo B KZN221	vu Municipalities uMshwathi	28 298	29 543 3 076	30 868 3 214	
		B KZN222	uMngeni	3 929	4 102	4 286	
		B KZN223	Mpofana	1 964	2 050	2 142	
		B KZN224	iMpendle	1 964	2 050	2 142	
		B KZN225	Msunduzi Mkhambathini	13 568	14 165	14 800	
		B KZN226 B KZN227	Richmond	981 2 946	1 024 3 076	1 070 3 214	
Monitoring System:	* Quarterly financial reporting by local municipalities	C DC22	uMgungundlovu District Municipality				
	* Annual close-out reports	Total: uThukela Mu		13 744	14 349	14 990	
	* On-site monitoring visits	B KZN235	Okhahlamba	1 964	2 051	2 142	
	<ul> <li>Monitoring in accordance with DORA and signed MOAs</li> </ul>	B KZN237 B KZN238	iNkosi Langalibalele	5 890	6 149	6 424	
	and signed works	B KZN238 C DC23	Alfred Duma uThukela District Municipality	5 890	6 149	6 424	
		Total: uMzinyathi M		8 838	9 227	9 640	
		B KZN241	eNdumeni	3 929	4 103	4 286	
		B KZN242	Nquthu	1 964	2 050	2 142	
		B KZN244 B KZN245	uMsinga uMvoti	981 1 964	1 024 2 050	1 070 2 142	
		C DC24	uMzinyathi District Municipality	1 904	2 050	2 142	
Conditions:	* Subject to approved budget	Total: Amajuba Mur		8 954	9 348	9 767	
	<ul> <li>Subject to signed MOA with local municipality</li> </ul>	B KZN252	Newcastle	6 992	7 300	7 627	
		B KZN253 B KZN254	eMadlangeni Dannhauser	981 981	1 024 1 024	1 070 1 070	
		C DC25	Amajuba District Municipality	901	1 024	1070	
		Total: Zululand Mun		9 430	9 845	10 286	
Allocation Criteria:	<ul> <li>Allocated by project need and cost</li> </ul>	B KZN261	eDumbe	1 964	2 050	2 142	
		B KZN262 B KZN263	uPhongolo AbaQulusi	1 964 3 540	2 050 3 697	2 142	
		B KZN263 B KZN265	AbaQulusi Noncoma	3 540 981	3 697	3 862 1 070	
		B KZN266	Ulundi	981	1 024	1 070	
		C DC26	Zululand District Municipality				
		Total: uMkhanyakud		8 479	8 852	6 448	
		B KZN271 B KZN272	uMhlabuyalingana Jozini	1 964 981	2 050 1 024	1 242 1 070	
		B KZN272	Mtubatuba	3 570	3 728	2 894	
		B KZN276	Big Five Hlabisa	1 964	2 050	1 242	
		C DC27	uMkhanyakude District Municipality				
		Total: King Cetshwa B KZN281	yo Municipalities	18 428 1 964	19 239 2 050	19 201 1 242	
		B KZN282	uMhlathuze	9 593	10 016	1 242	
Projected Life:	* Current MTEF	B KZN284	uMlalazi	4 909	5 125	5 355	
		B KZN285	Mthonjaneni	981	1 024	1 070	
		B KZN286 C DC28	Nkandla Kina Cataluusus District Musicipality	981	1 024	1 070	
		C DC28 Total: iLembe Munic	King Cetshwayo District Municipality cipalities	9 817	10 249	8 908	
MTEF Allocation:		B KZN291	Mandeni	2 946	3 076	3 214	
	R thousand	B KZN292	KwaDukuza	5 890	6 149	4 624	
		B KZN293	Ndwedwe	981	1 024	1 070	
2023/24	193 802	B KZN294 C DC29	Maphumulo				
2023/24 2024/25		Total: Harry Gwala I	iLembe District Municipality Municipalities	6 872	7 174	7 496	
2025/26		B KZN433	Greater Kokstad	1 964	2 050	2 142	
		B KZN434	uBuhlebezwe	981	1 024	1 070	
Payment schedule:	* In terms of signed agreements	B KZN435 B KZN436	uMzimkhulu	981	1 024	1 070	
		B KZN436 C DC43	Dr Nkosazana Dlamini Zuma Harry Gwala District Municipality	2 946	3 076	3 214	
		Unallocated	many Gwala District Municipality				
		Total		193 802	202 329	206 904	

			Commun	ity Library Services grant			
	<u>Information</u>		Name of Municipality	2023/24 Allocation R'000	2024/25 Allocation R'000	2025/26 Allocation R'000	
Purpose:	<ul> <li>* To provide access to modern day technology</li> </ul>	A KZN2000	eThekwini	9 310	9 899	10 156	
	and information resources	Total: Ugu Municip		5 891	6 150	7 698	
	<ul> <li>To secure library collections</li> <li>To provide relevant collections of material in</li> </ul>	B KZN212 B KZN213	uMdoni uMzumbe	2 359	2 463	2 573 1 272	
	libraries which meet the needs of communities	B KZN214	uMuziwabantu	969	1 011	1 057	
	* To provide for staffing and operational cost of new	B KZN216	Ray Nkonyeni	2 563	2 676	2 796	
	new library facilities	C DC21	Ugu District Municipality				
Measurable Outputs:	<ul> <li>Libraries providing access to internet and other ICT facilities for the public and staff to</li> </ul>	Total: uMgungundl B KZN221	ovu Municipalities uMshwathi	3 417 254	3 566 265	4 999 277	
	provide training	B KZN221 B KZN222	uMngeni	254	205	554	
	<ul> <li>Secured collections for public access</li> </ul>	B KZN223	Mpofana	254	265	277	
	* Appropriately staffed libraries that provide	B KZN224	iMpendle	254	265	277	
	professional library services	B KZN225	Msunduzi	870	908	949	
		B KZN226	Mkhambathini	1 023	1 068	1 116	
	* Manitarian in anomenany with DODA	B KZN227	Richmond	254	265	1 549	
Monitoring System:	<ul> <li>Monitoring in accordance with DORA and signed MOAs</li> </ul>	C DC22 Total: uThukela Mu	uMgungundlovu District Municipality nicipalities	3 570	3 727	4 709	
	* Quarterly financial reporting by local municipalities	B KZN235	Okhahlamba	1 023	1 067	1 929	
	* Annual close out reports	B KZN237	iNkosi Langalibalele	762	796	832	
	<ul> <li>* On-site monitoring visits</li> </ul>	B KZN238	Alfred Duma	1 785	1 864	1 948	
	<ul> <li>Meetings with municipalities</li> </ul>	C DC23	uThukela District Municipality				
		Total: uMzinyathi N		3 831	5 500	6 723	
		B KZN241 B KZN242	eNdumeni Nauthu	1 223 2 046	1 277 2 886	1 334 3 504	
		B KZN244	uMsinga	308	1 072	1 608	
		B KZN245	uMvoti	254	265	277	
		C DC24	uMzinyathi District Municipality				
Conditions:	<ul> <li>Subject to approved budget</li> <li>Subject to signed MOA with local municipality</li> </ul>	Total: Amajuba Mu B KZN252	nicipalities Newcastle	4 936 2 595	5 903 2 709	5 661 3 108	
	Subject to signed MOA with local municipality	B KZN253	eMadlangeni	969	1 012	1 057	
		B KZN254	Dannhauser	1 372	2 182	1 496	
		C DC25	Amajuba District Municipality				
		Total: Zululand Mu		5 864	6 122	7 669	
Allocation Criteria:	<ul> <li>Allocated in terms of the approved business plan for the conditional grant</li> </ul>	B KZN261 B KZN262	eDumbe	1 426 508	1 489 530	1 556 1 826	
		B KZN262 B KZN263	uPhongolo AbaQulusi	1 223	1 277	1 826	
		B KZN265	Nongoma	1 684	1 758	1 837	
		B KZN266	Ulundi	1 023	1 068	1 116	
		C DC26	Zululand District Municipality				
		Total: uMkhanyaku		12 320 969	12 863	13 439	
		B KZN271 B KZN272	uMhlabuyalingana Jozini	969 6 357	1 012 6 637	1 057 6 934	
		B KZN275	Mtubatuba	2 341	2 444	2 554	
		B KZN276	Big Five Hlabisa	2 653	2 770	2 894	
		C DC27	uMkhanyakude District Municipality				
		Total: King Cetshw B KZN281	ayo Municipalities	9 671 1 223	10 097 1 277	10 826 1 334	
		B KZN281 B KZN282	uMtolozi uMblathuze	1 223	1 277 2 868	1 334	
Projected Life:	* Current MTEF	B KZN284	uMlalazi	562	2 000 587	2 990 891	
		B KZN285	Mthonjaneni	254	265	277	
		B KZN286	Nkandla	4 885	5 100	5 328	
		C DC28	King Cetshwayo District Municipality				
MTEE Alloostist		Total: iLembe Muni		5 935	6 197	6 475	
MTEF Allocation:	R thousand	B KZN291 B KZN292	Mandeni KwaDukuza	1 477 762	1 542 796	1 611 832	
	K ulousand	B KZN292 B KZN293	Ndwedwe	1 023	1 068	1 116	
		B KZN294	Maphumulo	2 673	2 791	2 916	
2023/2		C DC29	iLembe District Municipality				
2024/2		Total: Harry Gwala		3 723	4 637	5 1 5 2	
2025/2	26 83 507	B KZN433	Greater Kokstad	1 223	2 027	1 334	
Boymont ophoduls	* In terms of the MOA for conditional grant	B KZN434 B KZN435	uBuhlebezwe uMzimkhulu	254 1 023	265	277	
Payment schedule:	<ul> <li>In terms of the MOA for conditional grant projects</li> </ul>	B KZN435 B KZN436	uMzimkhulu Dr Nkosazana Dlamini Zuma	1 023	1 068 1 277	1 929 1 612	
	projecta	B KZN436 C DC43	Dr Nkosazana Dlamini Zuma Harry Gwala District Municipality	1 223	12//	1 612	
		Unallocated	nany onald District municipality				
		Total		68 468	74 661	83 507	

The Provincial Treasury hereby publishes transfers to municipalities in terms of Section 30(2) of the Division of Revenue Act, 2023 Vote 11: Co-operative Governance and Traditional Affairs

		Name:	Small Town	Rehabilitation	Rehabilitation programme			
	Information		Name of Municipality	2023/24 Allocation R'000	2024/25 Allocation R'000	2025/26 Allocation R'000		
Purpose:	* Support small and rural municipalities with	A KZN2000	eThekwini					
	the rehabilitation of small towns as local centres of economic activity and nodes of	Total: Ugu Municip B KZN212	alities uMdoni	3 700 3 700	15 000 15 000			
	concentrated and focused delivery of	B KZN212 B KZN213	uMzumbe	3700	15 000			
	services	B KZN214	uMuziwabantu					
		B KZN216	Ray Nkonyeni					
Measurable Outputs:	* Design/Operational Plan/BOQs	C DC21 Total: uMgungundl	Ugu District Municipality					
icusuluble Outputs.	* Contractor appointment	B KZN221	uMshwathi					
	* Site establishment	B KZN222	uMngeni					
	* Works implementation	B KZN223	Mpofana					
	* Works completion	B KZN224 B KZN225	iMpendle Msunduzi					
		B KZN225 B KZN226	Mkhambathini					
		B KZN227	Richmond					
Monitoring System:	* Montly PSC meetings	C DC22	uMgungundlovu District Municipality					
	* Project Ghant Chart - Actual v Planned	Total: uThukela Mu	nicipalities	7 100	-			
	* Monthly municipal expenditure/	B KZN235	Okhahlamba	7 100	Т			
	progress reports * Memorandum of Agreement and	B KZN237 B KZN238	iNkosi Langalibalele Alfred Duma					
	<ul> <li>Memorandum of Agreement and business plan</li> </ul>	B KZN238 C DC23	Alfred Duma uThukela District Municipality					
	* Monitor MOA compliance and	Total: uMzinyathi M		-	-			
	Project Management	B KZN241	eNdumeni					
		B KZN242	Nquthu					
		B KZN244 B KZN245	uMsinga					
		B KZN245 C DC24	uMvoti uMzinyathi District Municipality					
Conditions:	* The transfer is conditional subject to:	Total: Amajuba Mu						
	1. A business plan	B KZN252	Newcastle					
	2. A Council/Board Resolution	B KZN253	eMadlangeni					
	3. Signing of the MOAs	B KZN254	Dannhauser					
	4. Separate grant vote	C DC25	Amajuba District Municipality					
	<ol><li>Per cent project completion of previously allocated grants</li></ol>							
	6. Compliance to department grant							
	transfer manual	Total: Zululand Mu	nicipalities	3 000	5 000			
Allocation Criteria:	* Alignment to the NDP and PGDS	B KZN261	eDumbe					
	(Spatial Equity : Hierarchy of Nodes)	B KZN262 B KZN263	uPhongolo AbaQulusi	3 000	5 000			
	through focused investment into strategic projects that contribute to boosting the	B KZN265	Noncoma	3 000	5 000			
	socio economic viability of towns and cities	B KZN266	Ulundi					
	* Prioritisation within the Municipal Spatial	C DC26	Zululand District Municipality					
	Development Framework	Total: uMkhanyaku		1 900	6 300			
		B KZN271 B KZN272	uMhlabuyalingana Jozini					
		B KZN272 B KZN275	Mtubatuba	1 900	6 300			
		B KZN276	Big Five Hlabisa					
		C DC27	uMkhanyakude District Municipality					
		Total: King Cetshw B KZN281	ayo Municipalities uMfolozi		-			
		B KZN281 B KZN282	uMfolozi uMhlathuze					
Projected Life:	* MTEF	B KZN284	uMlalazi					
		B KZN285	Mthonjaneni					
		B KZN286	Nkandla					
		C DC28	King Cetshwayo District Municipality					
MTEF Allocation:		Total: iLembe Muni B KZN291	Mandeni		-			
	R thousand		KwaDukuza					
2023/2		B KZN293	Ndwedwe					
2024/2		B KZN294	Maphumulo					
2025/2	26	C DC29	iLembe District Municipality		10.055			
		Total: Harry Gwala B KZN433	Municipalities Greater Kokstad		10 260 10 260			
		B KZN433 B KZN434	uBuhlebezwe		10 200			
ayment schedule:	* As per agreement with municipality	B KZN435	uMzimkhulu					
		B KZN436	Dr Nkosazana Dlamini Zuma					
		C DC43	Harry Gwala District Municipality					
		Unallocated						
		Total		15 700	36 560			

### **PROVINCIAL NOTICE 448 OF 2023**

#### PROVINCIAL GAZETTE PUBLISHING OF PLANNED EXPENDITURE FOR ACCREDITED MUNICIPALITIES

The Provincial Treasury hereby publishes transfers to municipalities in terms of Section 29(2) of the Division of Revenue Act, 2022

#### Vote 8: Human Settlements

		Name:	Planned expenditure from HSDG - level one			
			or two Accredite	d Municipalities		
	<u>Information</u>		Name of Municipality	2022/23 Allocation R'000		
Purpose:	* To provide compensation to accredited	A KZN2000	eThekwini	479 666		
	municipalities for operation costs	Total: Ugu Municip		148 021		
		B KZN212 B KZN213	uMdoni uMzumbe			
		B KZN214	uMuziwabantu			
		B KZN216	Ray Nkonyeni	148 021		
Measurable Outputs:	* The measurable outputs are stipulated in the	C DC21	Ugu District Municipality	405.000		
viedourable Outputs.	protocol agreement between the department	B KZN221	lovu Municipalities uMshwathi	125 390		
	and the municipalities	B KZN222	uMngeni			
		B KZN223	Mpofana			
		B KZN224	iMpendle			
		B KZN225 B KZN226	Msunduzi Mkhambathini	125 390		
		B KZN220	Richmond			
Monitoring System:	* Quarterly performance reports and review	C DC22	uMgungundlovu District Municipality			
	meetings with the municipalities	Total: uThukela M		59 472		
		B KZN235	Okhahlamba			
		B KZN237	iNkosi Langalibalele			
		B KZN238	Alfred Duma	59 472		
		C DC23	uThukela District Municipality			
		Total: uMzinyathi I B KZN241	eNdumeni			
		B KZN242	Nguthu			
		B KZN244	uMsinga			
		B KZN245	uMvoti			
	* Department to enter into a bilateral	C DC24	uMzinyathi District Municipality			
Conditions:	agreement with the	Total: Amajuba Mu	inicipalities	131 615		
	municipality before transfer of funds	B KZN252	Newcastle	131 615		
	* Funds to be utilised for the purpose	B KZN253	eMadlangeni			
	stipulated in the agreement	B KZN254	Dannhauser			
		C DC25	Amajuba District Municipality			
Ilocation Criteria:	* Municipalities must be accredited; and	Total: Zululand Mu B KZN261	eDumbe			
	* Approval of business plans by the MEC for	B KZN262	uPhongolo			
	Human Settlements	B KZN263	AbaQulusi			
		B KZN265	Nongoma			
		B KZN266 C DC26	Ulundi Zululand District Municipality			
		Total: uMkhanyaki				
		B KZN271	uMhlabuyalingana			
		B KZN272	Jozini			
		B KZN275	Mtubatuba			
		B KZN276 C DC27	Big Five Hlabisa uMkhanyakude District Municipality			
		Total: King Cetshv		27 153		
		B KZN281	uMfolozi			
	* 3 Years then reviewed	B KZN282	uMhlathuze	27 153		
Projected Life:		B KZN284 B KZN285	uMlalazi Mthonjaneni			
		B KZN286	Nkandla			
		C DC28	King Cetshwayo District Municipality			
		Total: iLembe Mun		22 324		
ITEF Allocation:		B KZN291	Mandeni			
2022/2	R thousand 3 993 641	B KZN292 B KZN293	KwaDukuza Ndwedwe	22 324		
2022/2	- 355 041	B KZN294	Maphumulo			
		C DC29	iLembe District Municipality			
		Total: Harry Gwala				
		B KZN433	Greater Kokstad			
ayment schedule:	* Quarterly	B KZN434 B KZN435	uBuhlebezwe uMzimkhulu			
ayment soneuule.	additiony	B KZN435 B KZN436	uwzimknuju Dr Nkosazana Dlamini Zuma			
		C DC43	Harry Gwala District Municipality			
		Unallocated				
		Total		993 641		

PROVINCIAL GAZETTE PUBLISHING OF PLANNED EXPENDITURE FOR ACCREDITED MUNICIPALITIES

The Provincial Treasury hereby publishes planned expenditure for accredited municipalities in terms of <u>Section 12(6)</u> of the Division of Revenue Act, 2022

#### Vote 8: Human Settlements

			Name:	Planned expenditue	
	Information			Municipa	
	Information			Name of Municipality	2022/23 Allocation R'000
Purpose:	* To provide funding to facilitate a programmatic and inclusive approach to upgrading informal	A Tota	KZN2000 al: Ugu Municip	eThekwini valities	55 365
	settlements	в	KZN212	uMdoni	
		B	KZN213 KZN214	uMzumbe uMuziwabantu	
		В	KZN214 KZN216	Ray Nkonyeni	-
		С	DC21	Ugu District Municipality	
Measurable Outputs:	* Programmatic province-wide informal settlements upgrading	Tot	al: uMgungund	lovu Municipalities	71 073
	upgrading strategy.	в	KZN221	uMshwathi	
	* Number of households provided with secure tenure.	В	KZN222	uMngeni	
	* Number of informal settlements provided with interim and	в	KZN223	Mpofana	
	permanent municipal engineering services.	В	KZN224	iMpendle	
	<ul> <li>Hectares of land acquired for in situ upgrading for category for category B1 settlements.</li> </ul>	B	KZN225 KZN226	Msunduzi	71 073
	* Number of in situ individually serviced sites developed.	B	KZN226 KZN227	Mkhambathini Richmond	
Monitoring System:	* Quarterly performance reports and review	c	DC22	uMgungundlovu District Municipality	
monitoring oystem.	meetings with the municipalities		al: uThukela Mu		860
		В	KZN235	Okhahlamba	
		в	KZN237	iNkosi Langalibalele	
		в	KZN238	Alfred Duma	860
		С	DC23	uThukela District Municipality	
		Tota	al: uMzinyathi M		-
		В	KZN241 KZN242	eNdumeni Nquthu	
		в	KZN244	uMsinga	
		в	KZN245	uMvoti	
		С	DC24	uMzinyathi District Municipality	
Conditions:	* The payment schedule submitted by provinces should be	Tot	al: Amajuba Mu	nicipalities	478 733
	derived from the cash flows contained in the approved	В	KZN252	Newcastle	478 733
	upgrading plans.	В	KZN253	eMadlangeni	
	<ul> <li>Draft and final informal settlements upgrading plans must be aligned to provincial annual performance plans.</li> </ul>	BC	KZN254 DC25	Dannhauser Amajuba District Municipality	
	must be aligned to provincial annual performance plans.		al: Zululand Mu	, , ,	
Allocation Criteria:	* The grant is allocated to all provinces.	в	KZN261	eDumbe	
	These funds are also allocated in line with the HSDG	в	KZN262	uPhongolo	
	formula approved by Human Settlements MINMEC and	в	KZN263	AbaQulusi	
	and National Treasury.	В	KZN265	Nongoma	
		B C	KZN266 DC26	Ulundi Zululand District Municipality	
				Ide Municipalities	
		в	KZN271	uMhlabuyalingana	
		в	KZN272	Jozini	
		В	KZN275	Mtubatuba	
		B	KZN276 DC27	Big Five Hlabisa uMkhanyakude District Municipality	
		-		vayo Municipalities	21 292
		В	KZN281	uMfolozi	21232
		в	KZN282	uMhlathuze	21 292
Projected Life:	* This is a long term grant as government must assist the	в	KZN284	uMlalazi	
	poor with the provision of human settlements	В	KZN285	Mthonjaneni	
	in terms of the Constitution.	B	KZN286 DC28	Nkandla Kina Cataburgur, District Musicipality	
		Ŭ	al: iLembe Mun	King Cetshwayo District Municipality	70 308
MTEF Allocation:		в	KZN291	Mandeni	10 500
	R thousand		KZN292	KwaDukuza	70 308
2022/2		в	KZN293	Ndwedwe	
		в	KZN294	Maphumulo	
		С	DC29	iLembe District Municipality	
			al: Harry Gwala		-
		B	KZN433 KZN434	Greater Kokstad	
Payment schedule:	* Monthly instalments as per the payment schedule	B	KZN434 KZN435	uBuhlebezwe uMzimkhulu	
	approved by National Treasury.	В	KZN435 KZN436	Dr Nkosazana Dlamini Zuma	
		с	DC43	Harry Gwala District Municipality	
		Un	allocated		
		1 -	tal		697 631

## **PROVINCIAL NOTICE 449 OF 2023**

	<b>transport</b> Department:         Transport         Province of KwaZulu-Natal		GAZETTE LGKZNG47-2023-FEB REGION: ALL
1)	Application Number: APP0141900	2)	Gazette Number: LGKZNG47-2023-FEB
3)	Applicant: ES CELE ID NO. 5403080415087 Association: ESHOWE & DISTRICT TAXI OWNERS ASS.	4)	Applicant Address: P O BOX 198 GINGINDLOVU 3800
5)	Existing Licence Holder: NOT APPLICABLE ID NO. NOT APPLICABLE	6)	Existing Licence Holder Address: NOT APPLICABLE
7)	Type of application: ADD AUTHORISATIONS/ROUTES	8)	Operating Licence Number: LGKZN0703001684
9)  1)	Vehicle Type: MINIBUS Region: KING CETSHWAYO	10)	1 X 15 (SEATED) + 0 (STANDING)
12.1	22071T12059J10052082 - ESHOWE TO JOHANNESBURG FROM ESHOWE TAXI RANK (NO.47) TURN LEFT TO OSBORN ROAE PROCEED R66, PROCEED R66 TO NDUNDULU MOUNTAIN PASS M SET DOWN PASSENGERS IN NEWCASTLE GO STRAIGHT TO (T-JU PROCEED, TURN RIGHT TO R23 HIDLERBURG PASS GREYLENST/ RISSIK STREET, TURN RIGHT DEVELOUS, PROCEED TO SIZWE TA	ELMOTH, TURN R NCTION) TURN RI AND AND BALFOU	34 TO VRYHEID DROP PASSENGERS, PROCEED PASS UTRECHT GHT TO N11, VOLKSRUST TURN LEFT TO R543, STANDERTON R TURN RIGHT TO N3 FREEWAY, PROCEED AND TURN RIGHT

	transport Department: Transport Province of KwaZulu-Natal		GAZETTE LGKZNG47-2023-FEB REGION: ALL
1)	Application Number: APP0148618	2)	Gazette Number: LGKZNG47-2023-FEB
3)	Applicant: NC DLAMINI ID NO. 6810150801088 Association: NOT AVAILABLE	4)	Applicant Address: 101 FOLKSTONE ROAD SEAVIEW 4094
5)	Existing Licence Holder: NOT APPLICABLE ID NO. NOT APPLICABLE	6)	Existing Licence Holder Address: NOT APPLICABLE
7)	Type of application: NEW OPERATING LICENCE	8)	Operating Licence Number: NOTAVAILABLE
9)	Vehicle Type: OTHER	10)	1 X 0 (SEATED)
11)	Region: ETHEKWENI AND ILEMBE		
12.1	KZPRERC2898215 - SCHOLARS AND THEIR PERSONAL EFFECTS: HOUSE NO.101 FOLKSTONE ROAD TO HILLARY PRIMARY SCHOOL THE VEHICLE STARTS AT HOME HOUSE NO.101 FOLKSTONE ROAD WI PROCEED STRAIGHT AT T-JUNCTION TURN LEFT TO JOIN HELMSDALE JUNCTION TURN RIGHT TO JOIN SARNIA ROAD PROCEED TO HOUSE I PROCEED STRAIGHT PASS PRIMED HEALTH CARE CENTRE PROCEED BELLAIR PRIMARY SCHOOL AND DROP OFF 4 LEARNERS MAKE A U-TI STRAIGHT PASS SHELLGARAGE PROCEED TO HILLARY PRIMARY SCH I RETURN HOME PARK THE VEHICLE AND WAIT FOR SCHOOL DEPART	E ROAD PROC NO.98 AND PIO STRAIGHT A JRN PROCEEL IOOL AND DRO	EED TO HOUSE NO.154 AND PICK UP 2 LEARNERS PROCEED AT T- XK UP 1 LEARNER PROCEED PASS THE ROSSBURGH CENTOTAPH T -JUNCTION TURN LEFT TO JOIN PURLEY ROAD PROCEED TO ) AT T-JUNCTION TURN LEFT TO RE-JOIN SARNIA ROAD PROCEED DP OFF 3 LEARNERS.

		<b>transport</b> Department: Transport Province of KwaZulu-Natal		GAZETTE LGKZNG47-2023-FEB REGION: ALL
1)	Application Nur	nber: APP0148889	2)	Gazette Number: LGKZNG47-2023-FEB
3)	Applicant: SV N ID NO. 80092956 Association: KL		4)	Applicant Address: PRIVATE BAG 9984 LADYSMITH 3370
5)	Existing Licence ID NO. NOT APP	e Holder: NOT APPLICABLE PLICABLE	6)	Existing Licence Holder Address: NOT APPLICABLE
7)	Type of applicat	tion: NEW OPERATING LICENCE	8)	Operating Licence Number: NOTAVAILABLE
9) 11)	Vehicle Type: M Region: UTHUK		10)	1 X 15 (SEATED) + 0 (STANDING)
12.1	2202DH2100BF0	0051129 - UMBULWANE TO LADYSMITH / LYELL ST	REET TAXI RANK	
				TURN RIGHT INTO MADIBA ROAD INTO CEMETRY ROAD, TURN RN LEFT INTO CRAWSHAW ROAD AND TURN INTO LYLL STREET
	ALTERNATIVEL RANK.	Y, FROM ALFRED STREET TURN LEFT INTO MURCI	HISON STREET, TU	RN LEFT INTO KING STREET TURN INTO LYELL STREET TAXI
		E TAXI RANK COMMUNITY HALL, TURN LEFT INTO T EA IN PIETERS, TURN LEFT INTO BLUE STREET, TI		JRN LEFT INTO PIETERS, TURN LEFT INTO WESTERN GATE IETERS TAXI RANK.
		Y, FROM PIETERS ROAD TURN LEFT INTO P333 RC FURN LEFT INTO PIERTERS TAXI RANK.	DAD, TURN RIGHT I	NTO PIETERS INDISTRIAL AREAS IN PIETERS, TURN LEFT INTO

		<b>transport</b> Department: Transport Province of KwaZulu-Natal		GAZETTE LGKZNG47-2023-FEB REGION: ALL
1)	Application Nun	nber: APP0149164	2)	Gazette Number: LGKZNG47-2023-FEB
3)	Applicant: NS K ID NO. 67011754 Association: NC	136085	4)	Applicant Address: P211 SECTION 7 MADADENI 2951
5)	Existing Licence ID NO. NOT APP	e Holder: NOT APPLICABLE PLICABLE	6)	Existing Licence Holder Address: NOT APPLICABLE
7)	Type of applicat	ion: NEW OPERATING LICENCE	8)	Operating Licence Number: NOTAVAILABLE
9)	Vehicle Type: O	THER	10)	1 X 6 (SEATED) + 0 (STANDING)
11)	Region: AMAJU	BA		
12.1	KZPRERC2902870 - SCHOLARS AND THEIR PERSONAL EFFECTS: HOUSE P211 SECTION 7, MADADENI TO CATHULANI J.P. SCHOOL STARTING AT HOUSE P211 SECTION 7, MADADENI DRIVE STRAIGHT AND TURN LEFT TO LOCAL STREET DRIVE STRAIGHT TO HOUSE P270 SECTION 7, MADADENI TO PICK UP 1 LEARNER, DRIVE STRAIGHT TURN LEFT TO LOCAL STREET DRIVE TO HOUSE P281 SECTION 7, MADADENI TO PICK UP 1 LEARNER, DRIVE STRAIGHT TURN RIGHT TO LOCAL STREET DRIVE STRAIGHT TO HOUSE P1002 SECTION 7, MADADENI TO PICK UP 2 LEARNERS, DRIVE STRAIGHT TURN TO LOCAL STREET DRIVE STRAIGHT TO HOUSE P1011 SECTION 7, MADADENI TO PICK UP 2 LEARNERS, DRIVE STRAIGHT TURN TO LOCAL STREET DRIVE STRAIGHT TO HOUSE P1011 SECTION 7, MADADENI TO PICK UP 1 LEARNER. DRIVE STRAIGHT TO NO LOCAL STREET DRIVE STRAIGHT TO HOUSE P1024 SECTION 7, MADADENI TO PICK UP 1 LEARNERS. DRIVE STRAIGHT TURN LEFT ONTO LOCAL STREET, DRIVE STRAIGHT 0 4 WAY STOP AND TURN LEFT TO F SECTION 6, MADADEI, DRIVE STRAIGHT ON STOP SIGN TURN LEFT DRIVE STRAIGHT TO DROP ZONE AT ZAMOKUHLE CRECHE DROP OFF 4 LEARNERS. DRIVE STRAIGHT TURN LEFT ONTO LOCAL STREET DRIVE STRAIGHT TO DROUSE F108 SECTION 6 MADADENI TO PICK UP 2 LEARNERS. DRIVE STRAIGHT TURN LEFT DRIVE STRAIGHT TO DROP ZONE AT ZAMOKUHLE CRECHE DROP OFF 4 LEARNERS. DRIVE STRAIGHT TURN LEFT ONTO LOCAL STREET DRIVE STRAIGHT TO DROUSE F108 SECTION 6 MADADENI TO PICK UP 2 LEARNERS. DRIVE STRAIGHT TO NOUSE F 6168 SECTION 6 MADADENI TO PICK UP 2 LEARNERS. DRIVE STRAIGHT TO 3 WAY STOP AND TURN LEFT, DRIVE STRAIGHT TO HOUSE F 6168 SECTION 6 MADADENI TO PICK UP 2 LEARNERS. DRIVE STRAIGHT ON THE STOP SIGN TURN LEFT DRIVE STRAIGHT TO DROP PING ZONE AT CATHULANI J.P. SCHOOL DROP OFF 5 LEARNERS. IN AFTERNOON USE THE SAME ROUTE INN REVERSE TO PICK UP LEARNERS AT SCHOOLS AND DROP THE LEARNERS.			

		transport		GAZETTE	
9		Department:		LGKZNG47-2023-FEB	
4		Transport Province of KwaZulu-Natal		REGION: ALL	
1)	Application Nun	nber: APP0149420	2)	Gazette Number: LGKZNG47-2023-FEB	
3)	Applicant: TZ So ID NO. 66072203 Association: KV	OKHELA 314088 VANGWANASE TAXI ASSOCIATION	4)	Applicant Address: PO BOX 8461 KWANGWANASE 3973	
5)	Existing Licence ID NO. NOT APP	e Holder: NOT APPLICABLE PLICABLE	6)	Existing Licence Holder Address: NOT APPLICABLE	
7)	Type of applicat	tion: NEW OPERATING LICENCE	8)	Operating Licence Number: LGKZN0603000422	
9)	Vehicle Type: M		10)	1 X 9-16 (SEATED) + 0 (STANDING)	
11)	Region: UMKHA				
12.1		0052191 - KWANGWANASE TO DURBAN			
	MBAZWANA, PA PASS MBONAME TO DURBAN, MH	SS LOWER MKUZE, MDUKU, PASS HLUHLUWE, STRAIGHT 1 BI, TO MANDENI AND ONLY DROP PASSENGERS, PASS STA	O WEST NGER TA REET, W	YCLE, TURN LEFT TO R22, PASS NGUTSHANE, PASS MSELENI, ROAD, TURN LEFT TO N2, SOUTH PASS MFEKAYI, MTUBATUBA, AXI RANK, EMPANGENI, MAHARINI, GINGINDLOVU, STANGER ROAD /E PASS TRAIN BRIDGE, TURN LEFT R102, MNGENI ROAD, PASS	
12.2	22079A2207XJ10	0052192 - KWANGWANASE TO EMPANGENI			
	FROM KWANGWANASE WE TAKE R22/5 WEST ROAD, STRAIGHT TO EPHELINDABA CYCLE AND CONTINUE TO R522/5, PASS SKHEMELE AND CROSS PONGOLA RIVER, PASS MALWALWA BOOM GATE PASS BHAMBANANA AND TURN LEFT TO R522/1 TO JOZINI PASS NKOKONI, TURN LEFT TO N2 SOUTH, STRAIGHT N2, PASS MKUZE, PASS BABAYALAA HOTEL, PASS HLUHLUWE, PASS MTUBA, VIA MBONAMBI, PASS NSELENI STRAIGHT N2 Y- JUNCTION, TURN RIGHT TO R102, WE GO STRAIGHT TO THE SECOND ROBOT, TURN LEFT, TAKE RIGHT TO TANNER ROAD, TURN LEFT TO B-RANK AND RETURN TO SAME ROUTE.				
12.3	22079A22077Z10	0052193 - KWANGWANASE TO MKUZE			
	FROM KWANGWANASE TAXI RANK WE TAKE R22/5 WEST ROAD, STRAIGHT TO PHELINDABA CYCLE, TAKE R522/5 WEST, PASS SCABAZINI, PASS SKHEMELELE, PASS MAKWAKWA, PASS BHAMBANANA, TURN INTO R22/51 PASS JOZINI, NKONKONI, TURN LEFT INTO N2 SOUTH, DRIVE 12KM, TURN LEFT INTO MKUZE TAXI RANK AND RETURN ON THE SAME ROUTE.				
12.4	22079A22079A00052197 - KWANGWANASE TO MBAZWANA				
	VIA GENERAL O	R EGAGASINI, NGUTSHANA PASS MLAMULA, MSELENI HOS	NDABA C SPITAL, N	CYCLE, RETURN LEFT TO R22/0, PASS NSALAMANGA HIGH SCHOOL IBAZWANA TAXI RANK, DIRECT AND RETURN ON THE SAME ROUTE	
12.5		0052198 - KWANGWANASE TO MANZENGWENYA			
	FROM KWANGWANASE TAXI RANK WE TAKE R22/5 WEST ROAD, PASS ZANGOMENI, KWA-NONDWAYIZA, PASS PHELINDABA CYCLE, TURN LEFT TO R22/0, PASS KOFI PRIMARY, VILANCE NSALAMANGA HIGH SCHOOL, PASS EGAGASINI, NGUTSHANA, LEFT TO D1849 STRAIGHT TO D1849, PASS MAKATSINI, MAPHOYISENI, EMTHUZINI, PASS HLAHLAMBA STRAIGHT TO CHITHIMUZI AND MANZENGWENYA PRIMARY SCHOOL AND DIRECT AND RETURN USING THE SAME ROUTE				
12.6	22079A22079A00	0052199 - KWANGWANASE TO EMFIHLWENI			
	MASINGA HOME	STRAIGHT ROAD TO MFIHLWENI ROYAL AND RETURN TO		D1881, PASS SHAYIANA HIGH SCHOOL, PASS ZAMALEKA TO //E ROUTE	
12.7		0052200 - KWANGWANASE TO KWAPHUZAMINI			
	SOKA LEZANGO		R, PASS	, PASS STAR OF THE SEA HIGH SCHOOL NEAR BORDER RIGHT TO NAZARETH CHURCH TEMPLE AND MTHWETHWA OLD SHOP, DUTE	
12.8	22079A1205GJ10	0052209 - KWANGWANASE TO JOHANNESBURG			
	FROM KWANGWANASE WE TAKE R22/5 WEST ROAD PASS PHELINDABA CYCLE, PROCEED STRAIGHT TO R522/5 PASS SKHEMELELE TO MAKWAKWA BOOM GATE STRAIGHT TO BHAMBANANA TO JOZINI DAM, PROCEED STRAIGHT TO NKONKONI AND RIGHT TO N2, NORTH PASS PHONGOLA PASS TSHEJUBA HOSPITAL, PASS ERMELO WE PROCEED TO R17 BETHAL PASS TRICHARD VIA KING ROSE LESLEY, PASS SPRINGS, PASS BENONI VIA GERMISTON WE TAKE COMMERCIAL STREET STRAIGHT, TURN TO WALMARUS STREET, TURN TO WANDERES STREET TO THE PARK CITY TAXI RANK NO.1 AND RETURN USING THE SAME ROUTE.				

		<b>transport</b> Department: Transport Province of KwaZulu-Natal		GAZETTE LGKZNG47-2023-FEB REGION: ALL
1)	Application Nun	nber: APP0149514	2)	Gazette Number: LGKZNG47-2023-FEB
3)	Applicant: NQ S ID NO. 72081506 Association: NC	649087	4)	Applicant Address: UMKHOBOSA RESERVE WARD 1 ESIKHAWINI 3887
5)	Existing Licence ID NO. NOT APP	Belder: NOT APPLICABLE CLICABLE	6)	Existing Licence Holder Address: NOT APPLICABLE
7)	Type of applicat	ion: NEW OPERATING LICENCE	8)	Operating Licence Number: NOTAVAILABLE
9)	Vehicle Type: O	THER	10)	1 X 0 (SEATED)
11)	Region: KING C	ETSHWAYO		
12.1	SIBISI HOME, MF THE VEHICLE ST MDONI ROAD AM PICK UP 2 LEAR 2861 AMASHWID STREET, THEN F CONTINUE STRA INHLAVA STREE STREET, THEN T ONTO MDONI RC ONTO MDLEBE I TURN RIGHT AN CONTION MDLEBE T TURN RIGHT AN CONTO MDLEBE T TURN RIGHT AN CONTO MDONI RC LEARNERS THEI CENTRAL ARTEI STRAIGHT AND SAND OLIVE CL, VIA RICHARDIAI	ID PROCEED STRAIGHT THEN TURN LEFT ONTO MNYAMA. NERS, MAKE A U-TURN PROCEED STRAIGHT TURN RIGHT I) STREET AND PICK UP 1 LEARNER, PROCEED STRAIGHT PROCEED TO 286 MNSINSI STREET AND PICK UP 2 LEARNER T, PROCEED TO STOP AT 2041 INHLAVA STREET AND PICK ROCESSED TO 541 UPHEYANE STREET AND PICK UP 1 LE TURN LEFT THEN TURN RIGHT ONTO MOLEBE NTSHONA R DAD PROCEED STRAIGHT THEN STOP AT MTHETHWA RES MPUMA ROAD PROCEED STRAIGHT, PASS THE FET COLLE D CONTINUE STRAIGHT, TURN LEFT ONTO UNNAMED ROCA SIGHT TURN LEFT ONTO UNNAMED ROAD AND PROCEED TO D1597 ROAD, CONTINUE STRAIGHT THEN TURN RIGHT DAD PROCEED STRAIGHT, TURN LEFT ONTO UNNAMED ROCA SIGHT TURN LEFT ONTO UNNAMED ROAD AND PROCEED N CONTINUE STRAIGHT, AND JOIN P744 ROAD, PROCEED N CONTINUE STRAIGHT AND JOIN P744 ROAD, PROCEED N CONTINUE STRAIGHT THEN TURN RIGHT ONTO SAL STOP AT 102 CASSIANDRA ROAD, STEPPING STONE PRE- THE TURN RIGHT ONTOR ADD, THEN LEFT ONTO SAL STOP AT 102 CASSIANDRA ROAD, STEPPING STONE PRE- THE TURN RIGHT ONTOR ROAD, THEN LEFT ONTO SAL	CEED TO THI STRE THEN TU ERS, PRO IS, CONTI (UP 1 LE. ARNER, F OAD CON IDENCE A GE THEN AD PROCE TO DUBE T ONTO M D STRAIG DSS HIGH JGNA RO PRIMARY ALIGNA RO EARNERS	WAY R34 AND CONTINUE STRAIGHT THEN TURN LEFT TOWARD E AD THEN TURN LEFT ONTO VIA CASSIANDRA ROAD AND CONTINUE SCHOOL TO DROP OFF 6 LEARNERS, PROCEED EAST TOWARDS JAD, THEN RIGHT ONTO VIA RICHARDIA ROAD, CONTINUE TO 37

		<b>transport</b> Department: Transport Province of KwaZulu-Natal		<b>GAZETTE</b> LGKZNG47-2023-FEB REGION: ALL
1)	Application Nun	nber: APP0149935	2)	Gazette Number: LGKZNG47-2023-FEB
3)	Applicant:  MV ID NO. 2002/042 Association: NC		4)	Applicant Address: P.O BOX 1486 MANABA BEACH 4276
5)	Existing Licence ID NO. NOT APF	Holder: NOT APPLICABLE	6)	Existing Licence Holder Address: NOT APPLICABLE
7)	Type of applicat	ion: NEW OPERATING LICENCE	8)	Operating Licence Number: NOTAVAILABLE
9)	Vehicle Type: B	JS	10)	1 X 50 (SEATED) + 0 (STANDING)
11)	Region: UGU-O	GWINI		
12.1	KZPRERC290110 RETURN.	06 - FROM GAMALAKHE, PORT SHEPSTONE TO P	RE-ARRANGED PIC	X-UP POINTS WITHIN THE PROVINCE OF KWAZULU-NATAL AND

	<b>transport</b> Department:         Transport         Province of KwaZulu-Natal		GAZETTE LGKZNG47-2023-FEB REGION: ALL
1)	Application Number: APP0150200	2)	Gazette Number: LGKZNG47-2023-FEB
3)	Applicant: DZ LUKHELE ID NO. 6911260368081 Association: KLIPRIVER TAXI ASSOCIATION	4)	Applicant Address: PO BOX 374 LADYSMITH
5)	Existing Licence Holder: NOT APPLICABLE ID NO. NOT APPLICABLE	6)	3370 Existing Licence Holder Address: NOT APPLICABLE
7)	Type of application: NEW OPERATING LICENCE	8)	Operating Licence Number: NOTAVAILABLE
9)	Vehicle Type: MINIBUS	10)	1 X 15 (SEATED) + 0 (STANDING)
11)	Region: UTHUKELA		
12.1	2202DH2100BF00051106 - EZAKHENI TO LADYSMITH/EMNAMBITHI INBOUND. FROM APPROVED TAXI RANK AT SECTION E SUPERMARKET, CHIEF LUTHULI STREET TURN RIGHT INTO MOSES MABIDA STREET, TURN LEFT INTO P333 ROAD, TURN RIGHT INTO PIETERS ROAD, TURN LEFT TO HELPMEKAAR ROAD, DANSKRAAL LOAD AND OFFLOAD, PROCEED TO HELPMEKAAR ROAD, TURN LEFT INTO NEWCASTLE ROAD AND TURN LEFT INTO THOMPSON ROAD, ILLING ROAD LOAD AND OFFLOAD, TURN RIGHT INTO ALFRED STREET, TURN LEFT INTO CRAWSHAW ROAD INTO LYELL STREET TURN LEFT INTO LYELL STREET, ALTERNATIVELY, PROCEED ALONG ALFRED STREET TURN LEFT INTO MURCHISON STREET OF LOAD ALONG MURCHISON AND TURN LEFT INTO KING STEED AND LEFT INTO LYELL STREET AND TURN RIGHT INTO LYELL STREET TAXI RANK. OUTBOUND. FROM ILLING ROAD TAXI RANK, TURN RIGHT INTO ALFRED STREET, TURN RIGHT INTO NEWCASTLE ROAD N11, TURN LEFT INTO DRIEFONTEIN ROAD, TURN LEFT INTO D287 ROAD ALONG D287 OFFLOAD AND LOAD, TURN LEFT OR RIGHT INTO ESIDAKENI BURFORD TAXI RANK.		
12.2	NB: LOAD AND OFFLOAD AT APPROVED AREAS ONLY. 2202DH2100BF00051107 - EZAKHENI E SECTION TO PIETERS INDUST	RIAL AREA	
	INBOUND. FROM SECTION E SUPERMARKET, CHIEF LUTHULI STREET TURN LEI MADIBA, TURN RIGHT INTO RHOLIHLANHLA ROAD, ALONG RHOLIHLA OR FROM SECTION E SUPERMARKET, CHIEF ALBERT LUTHULI STREET,	ANHLA INTO PIE	TERS INDUSTRIAL AREA.

		<b>transport</b> Department: Transport Province of KwaZulu-Natal		GAZETTE LGKZNG47-2023-FEB REGION: ALL
1)	Application Nun	nber: APP0150317	2)	Gazette Number: LGKZNG47-2023-FEB
3)	Applicant: SD D ID NO. 48051952 Association: NC	29081	4)	Applicant Address: P O BOX 648 JOZINI KWAZULU-NATAL 3969
5)	Existing Licence ID NO. NOT APP	• Holder: NOT APPLICABLE ·LICABLE	6)	Existing Licence Holder Address: NOT APPLICABLE
7)	Type of applicat	ion: NEW OPERATING LICENCE	8)	Operating Licence Number: NOTAVAILABLE
9)	Vehicle Type: O	THER	10)	1 X 0 (SEATED)
11)	Region: UMKHA	NYAKUDE		
12.1	OTHOBOTHINI A THE VEHICLE ST RESIDENCE TO D850 ROAD AND TO SAME ROUTI	FETCH 2 KIDS THEN I TAKE SAME ROUTE BACK, I TH HEAD TO MAKHUNGA RESIDENCE AND FETCH 10 KI	EN TAKE THE D DS, I THEN HEA P449 TO P522	HEN I TURN LEFT TO D850 ROUTE TILL I ARRIVE AT MYENI 1837 TO NYATHI RESIDENCE TO FETCH 3 KIDS, I THEN TAKE THE D TO P522 TO JOZINI PRIMARY SCHOOL DROP AND TURN BACK TO MBHAMALI RESIDENCE AND FETCH 15 KIDS AND TAKE P522 IE ROUTE AFTERNOON BACK HOME.

		<b>transport</b> Department: Transport <b>Province of KwaZulu-Natal</b>		GAZETTE LGKZNG47-2023-FEB REGION: ALL
1)	Application Nur	nber: APP0150398	2)	Gazette Number: LGKZNG47-2023-FEB
3)	Applicant: LM D ID NO. 6103235 Association: ES		4)	Applicant Address: P.O BOX 1335 ESTCOURT 3310
5)	Existing Licence ID NO. NOT APP	e Holder: NOT APPLICABLE PLICABLE	6)	Existing Licence Holder Address: NOT APPLICABLE
7) 9) 11)	Type of applicat Vehicle Type: M Region: UTHUK		8) 10)	<b>Operating Licence Number:</b> NOTAVAILABLE 1 X 15 (SEATED) + 0 (STANDING)
12.1	2202EK2202EN0	0050211 - WEMBEZI TO ESCOURT		
	Q. DEPO, FIVE F	ROOM, NKWEZELA, TURN LEFT TO LOCKSLOY, NE	EWLANDS, LOADING O MARTIN ROAD, H	AND WEMBEZI RANK, INTO LONGHOMES, MAHHASHINI, KHWEZI, V. G AND OFFLOADING AND TURN INTO C SECTION LOADING AND ELLET ROAD, CONNOR STREET AND TURN LEFT INTO ALEXANDRA DRWARD ROUTE IN REVERSE.
	ALTERNATIVE F	ROUTE		
	ALEXANDRA ST	REET INTO TAXI RANK. OFFLOADING, LOADING A		BERT STREET, PHILLIP STREET, AND TURN RIGHT INTO ORWARD ROUTE IN REVERSE.
	SETTING DOWN	AND PICKING UP PASSENGERS:		
	2. NARROWTEX		EXANDRA STREET	INTO TAXI RANK.
12.2	2202EN2202DR1	0050199 - HLATHIKHULU TO MOOI RIVER		
10.0	ROUTE IN REVE	RSE.		
12.3	PASSENGERS E			N THE PROVINCE KZN ONLY. NO PICKING OR SETTING DOWN OF
12.4	FROM APPROVE ALEXANDRA ST	REET TO APPROVED TAXI RANK IN ALEXANDRA UMBER 5, PICKING UP AND SETTING DOWN ENR	STREET AND RETU	TO R103, INTO LORNE STREET, INTO HARDING STREET, INTO RN ALONG THE FORWARD ROUTE IN REVERSE (SUBJECT TO
	FROM APPROVE APPROVED TAX SETTING DOWN		ONG FORWARD RC	
	2. NARROWTEX	INTO LOSKOP ROAD. TO BROOMCLIFFE ROAD. TO BANK ROAD.		
12.5	FROM APPROVE PROCEED ALON ROAD, RICHMO	IG P29 OFFLOADING, PASS SHAYAMOYA, NEWLA	ANDS, LOCKSLOY, W	DADING TOWARDS ESCOURT PASS UMTSHEZI HIGH SCHOOL, VEMBEZI TOWNSHIP ALONG P29 INTO MARTIN ROAD, HELLET ITO TAXI RANK OFFLOAD AND LOAD AND RETURN ALONG
	ALTERNATIVE F	OUTE HARRY MILLER ROAD, ALBERT STREET, INTO PI	HILLIP STREET ANI	D ALONG ALEXANDRA STREET. INTO TAXI RANK.
12.6	FROM APPROVE			IMOND ROAD, LEFT INTO ALBERT STREET, RIGHT INTO PHILLIP TURN ALONG THE FORWARD ROUTE IN REVERSE.
12.7	FROM APPROVE	0050184 - ESIGODLWENI TO ESTCOURT ED TAXI RANK IN ESIGODLWENI, INTO R17, INTO . LEXANDRA TAXI RANK AND RETURN ALONG FOF	AND ALONG R103, I RWARD ROUTE IN F	NTO LORNE STREET, INTO HARDING STREET, INTO ALEXANDRA REVERSE.
12.8	2202EN2202EN0	0050197 - GCINUSIZI TO ESCOURT		
	SCHOOL, PROC			ND OFFLOADING TOWARDS ESCOURT PASS MTSHEZI HIGH NNOR STREET, LEFT INTO ALEXANDRA STREET, INTO TAXI RANK
	ALTERNATIVE F	OUTE.		
		INTO HARRY MILLER ROAD, RIGHT INTO SUBWA ANK AND RETURN ALONG FORWARD ROTE IN RE		TO ALBERT STREET, LEFT INTO PHILLIP STREET INTO ALEXANDRA
	SETTING DOWN	AND PICKING UP PASSENGERS:		
	2. NARROWTEX	ORY ROAD R103 INTO CONNOR STREET INTO AL INTO LOSKOP ROAD; TO BROOMCLIFFE ROAD; BANK ROAD.	EXANDRA STREET	INTO TAXI RANK.

		transport		GAZETTE
25		Department:		
		Transport		
	State State	Province of KwaZulu-Natal		REGION: ALL
12.9	2202EN2202EN0	00050198 - HLATHIKHULU TO ESCOURT		
	POLICE STATIO	N, TURN TO P29 LOADING ALONG THE R	326, INTO P391, ALONG D1240, PROCEED ALON OUTE UP DUTCH GOODHOME, OFFLOADING OI INTO ALEXANDRA STREET INTO TAXI RANK ESI	
		ED TAXI RANK IN HLATHIKHULU P170, IN REET RANK ESCOURT, DIRECT AND RE	TO R103, INTO DRUMMOND ROAD, INTO ALBER I'URN .	T STREET INTO HARDING STREET, INTO
	FROM APPROVI	ED TAXI RANK IN HLATHIKHULU P171 IN IDRA STREET INTO TAXI RANK ESCOUR	TO R103, INTO P29, HARRY MILLER ROAD, SUBV T AND RETURN.	VAY ROAD, ALBERT STREET, PHILLIP STREET,
	FROM APPROVI		8 JOIN P379, PASSING KWADLAMINI, KWANDAB STREET, ALEXANDRA STREET, INTO TAXI RANK	
	SETTING DOWN	AND PICKING UP PASSENGERS:		
	2. NARROWTEX 3. MASONITE IN	INTO LOSKOP ROAD; TO BROOMCLIFFE ROAD; TO BANK ROAD; AND	INTO ALEXANDRA STREET INTO TAXI RANK.	
12.10	2202EN2202EN0	00050200 - ESCOURT TO HOSPITAL.		
			TREET, LEFT INTO ALBERT STREET, RIGHT INT R103, INTO LORNE STREET, INTO HARDING STR	O DRUMMOND ROAD, INTO LORNE STREET EET, INTO ALEXANDRA STREET INTO THE TAXI
	OR			
		RANK INTO ALEXANDRA STREET, LEFT I ITE IN REVERSE.	INTO HARDING STREET, INTO THE R103 AND PP	ROCEED TO COLITA AND RETURN ALONG THE
12.11		00050201 - ESCOURT HOSTEL TO ESCOU	IRT	
	DRUMMOND RC		RIGHT INTO HARDING STREET, LEFT INTO ALE 03, LEFT INTO KEMPS ROAD AND PROCEED TO	BERT STREET, INTO EXTENSION ROAD, INTO THE HOSTEL TAXI RANK AND RETURN ALONG
12.12	FROM APPROVI	E ROAD, OFFLOADING ONLY, PASS SHA	9 LOADING AND OFFLOADING INTO EMTSHEZI YAMOYA, NEWLANDS, LOCKSLOY AND WEMBE ALEXANDRA STREET INTO TAXI RANK AND RET	ZI, INTO MARTIN ROAD, HELLET ROAD,
		HARRY MILLER ROAD, SUBWAY ROAD, OADING AND RETURN.	ALBERT STREET, PHILLIP STREET, ALONG ALE	XANDRA STREET INTO TAXI RANK
		HARRY MILLER ROAD, SUBWAY ROAD, OADING AND RETURN.	ALBERT STREET, PHILLIP STREET, ALONG ALE	XANDRA STREET INTO TAXI RANK
12.13	FROM MHUBHE AND TURN RIGH TURN LEFT INTO FROM MHUBHE	HT INTO P29 NTABAMHLOPHE ROAD, OF O ALEXANDRA STREET INTO TAXI RANK NI ALONG P17, DALTON, LOADING AND (	OFFLOADING ALONG THE WAY. PASS GREYST FLOADING, INTO MARTIN ROAD, HELLET ROAD, AND RETURN ALONG THE FORWARD ROUTE IN OFFLOADING ALONG THE WAY, PASS GREYSTC REET, AND TURN LEFT INTO ALEXANDRA STRE	, RICHMOND ROAD, CONNOR STREET, AND N REVERSE. DNE, BLUE HAZE, INTO P29 NTABAMHLOPHE
		HARRY MILLER ROAD, RIGHT INTO SUB THE TAXI RANK AND RETURN.	WAY ROAD, RIGHT INTO ALBERT STREET, LEF	T INTO PHILLIP STREET, INTO ALEXANDRA
	FROM P29. INTO AND RETURN.	D HARY MILLER ROAD, INTO SUBWAY RO	DAD, INTO ALBERT STREET INTO PHILLIPS STRE	ET INTO ALEXANDRA STREET INTO TAXI RANK
12.14	2202EN2202EN0	00050205 - MDWEBU TO ESCOURT		
	LOCHSLOY, WE		ONG D1382, LEFT INTO P29, PASS EMTSHEZI HI AD, RICHMOND ROAD, CONNOR STREET, LEFT	
12.15	2202EN2202EN0	00050206 - PHAPHAKHULU TO ESCOURT		
	LOADING AND C	OFFLOADING AND TURN RIGHT INTO R74	AGITTARIUS AVENUE, PHAPHAKHULU INTO R7 I, INTO R103, INTO LORNE STREET, INTO HARD G. LOADING AND RETURN ALONG THE FORWAI	

		<b>transport</b> Department: Transport Province of KwaZulu-Natal	GAZETTE LGKZNG47-2023-FEB REGION: ALL
12.16	2202EN2202EN0	0050207 - SHAYAMOYA TO ESCOURT.	
	LOADING AND C	OFFLOADING, PASS SHAYAMOYA, NEWLANDS	CONNOR STREET, INTO ALEXANDRA STREET INTO THE TAXI RANK. OFFLOADING,
	ALTERNATIVE R	OUTE	
		HARRY MILLER ROAD, SUBWAY ROAD, ALBE THE FORWARD ROUTE IN REVERSE.	RT STREET, ALONG ALEXANDRA STREET INTO THE TAXI RANK AND
	SETTING DOWN	AND PICKING UP PASSENGERS:	
	STREET INTO 2.NARROWTEX	INTO LOSKOP ROAD. FO BROOMCLIFFE ROAD. FO BANK ROAD.	ALEXANDRA
12.17	FROM APPROVE SCHOOL, INTO HELLET ROAD, I	P29, NTABAMHLOPHE ROAD, OFFLOADING O	IHLUNGWINI SCHOOL, A 1416, LOADING AND OFFLOADING INTO EMTSHEZI HIGH NLY PASS SHAYAMOYA, NEWLANDS, LOCKSLOY, WEMBEZI INTO A MARTIN ROAD, IN LEFT INTO ALEXANDRA STREET INTO THE TAXI RANK, OFFLOADING AND LOADING
	ALTERNATIVE FROM P29 INTO AND RETURN.	HARRY MILLER ROAD, SUBWAY ROAD, ALBE	RT STREET ALONG ALEXANDRA STREET, INTO THE TAXI RANK, OFFLOADING, LOADING
12.18	2202EN2202EN0	0050210 - SOBABILI TO ESCOURT	
	EMTSHEZI HIGH	I SCHOOL, SHAYAMOYA, NEWLANDS, LOCHSL	D1241, LEFT INTO P29 NTABAMHLOPHE ROAD LOADING AND OFFLOADING. PASS OY, WEMBEZI INTO MARTIN ROAD, HELLET ALEXANDRA STREET INTO THE TAXI RANK AND RETURN ALONG THE FORWARD ROUTE
	ALTRERANTIVE	ROUTE	
	FROM P29 INTO RETURN.	HARRY MILLER ROAD, SUBWAY ROAD, ALBE	RT STREET, PHILLIP STREET ALONG ALEXANDRA STREET INTO THE TAXI RANK AND
	SETTING DOWN	AND PICKING UP PASSENGERS:	
	STREET INTO 2.NARROWTEX	INTO LOSKOP ROAD. FO BROOMCLIFFE ROAD. FO BANK ROAD.	ALEXANDRA
12.19	2202EN2202EN0	0050216 - ESTCOURT TO FORDEVILLE.	
	AVENUE, STRAI	GHT TO 8TH AVENUE, LEFT TO 9TH AVENUE,	STREET, LEFT BOUGINVILLEA AND TURN RIGHT INTO 1ST AVENUE STRAIGHT TO 5TH LEFT TO 6TH AVENUE, RIGHT TO 4TH AVENUE, LEFT TO 3RD AVENUE STREET, LEFT K TO HIBISCUS AVENUES, LEFT INTO CANNA AVENUE, PASS THE FORDEVILLE HALL TO DRWARD ROUTE IN REVERSE
12.20	FROM APPROVE WAY. UP TO WE		TURN LEFT INTO P29 NTABAMHLOPHE ROAD LOADING AND OFFLOADING ALONG THE ROAD, HELLET ROAD, RICHMOND ROAD, CONNOR STREET ,TURN INTO ALEXANDRA D ROUTE IN REVERSE.
12.21	FROM APPROVE STREET, LEFT II ROAD, PROCEE REVERSE ROUT ALTERNATIVE B FROM KHWEZI U STRAIGHT TILL	NTO ALBERT STREET DROP/PICK ALONG LEF D STRAIGHT THEN RIGHT UNNAMED ROAD TO 'ES TO ESTCOURT TAXI RANK. 'ACKWARD ROUTE: JNNMAED ROADS WITH PASSENGERS INTO L	RS TURN RIGHT INTO ALEXANDRA STREET CROSSING ROBOTS TURN RIGHT PATERSON I LORNE STREET CROSSING THE BRIDGE DROP/PICK PROCEED, TURN LEFT KEMPS O KHWEZI DROPPING OFF PASSENGERS AND PICKING UP PASSENGERS ALONG ROAD IN EFT KEMPS ROAD, TURN RIGHT R103 CROSSING THE BRIDGE BECOMES LORNE STREET IT PHILIP STREET THEN RIGHT INTO APPROVED TAXI RANK IN ESTCOURT

		<b>transport</b> Department: Transport		GAZETTE LGKZNG47-2023-FEB REGION: ALL
	MARKING SAME	Province of KwaZulu-Natal		healon. All
3)	Applicant: NT D ID NO. 67031754		2) 4)	Gazette Number: LGKZNG47-2023-FEB Applicant Address: P.O BOX 1058 ESTCOURT
	Existing Licence ID NO. NOT APF	Beneficial Holder: NOT APPLICABLE	6)	3310 Existing Licence Holder Address: NOT APPLICABLE
9)	Type of applicat Vehicle Type: M Region: UTHUK		8) 10)	<b>Operating Licence Number:</b> NOTAVAILABLE 1 X 15 (SEATED) + 0 (STANDING)
12.1	2202EK2202EN0	0050211 - WEMBEZI TO ESCOURT		
	Q. DEPO, FIVE F OFFLOADING TU STREET INTO TA ALTERNATIVE R	IOOM, NKWEZELA, TURN LEFT TO LOCKSLOY, NEWL JRN RIGHT INTO P29 NTABAMHLOPHE ROAD INTO M XXI RANK, OFFLOADING AND LOADING AND RETURN OUTE	ANDS, LOADING IARTIN ROAD, H I ALONG THE FC	
	ALEXANDRA ST	AMHLOPHE HOAD, INTO HARRY MILLER HOAD, SUB REET INTO TAXI RANK. OFFLOADING, LOADING AND AND PICKING UP PASSENGERS:		SERT STREET, PHILLIP STREET, AND TURN RIGHT INTO ORWARD ROUTE IN REVERSE.
	2. NARROWTEX		ANDRA STREET	INTO TAXI RANK.
12.2	2202EN2202DR1	0050199 - HLATHIKHULU TO MOOI RIVER		
	ROUTE IN REVE	RSE.		1001 RIVER TAXI RANK AND RETURN ALONG THE FORWARD
12.3	2202EN2202EN0 PASSENGERS E			I THE PROVINCE KZN ONLY. NO PICKING OR SETTING DOWN OF
12.4	FROM APPROVE ALEXANDRA STI RESTRICTION N ALTERNATIVE R	REET TO APPROVED TAXI RANK IN ALEXANDRA STR UMBER 5, PICKING UP AND SETTING DOWN ENROUT OUTE.	REET AND RETU TE).	TO R103, INTO LORNE STREET, INTO HARDING STREET, INTO RN ALONG THE FORWARD ROUTE IN REVERSE (SUBJECT TO
	APPROVED TAX SETTING DOWN 1. BACON FACTO 2. NARROWTEX	I RANK IN ALEXANDRA STREET AND RETURN ALONG AND PICKING UP PASSENGERS. DRY ROAD R103 INTO CONNOR STREET INTO ALEXA INTO LOSKOP ROAD. TO BROOMCLIFFE ROAD. TO BANK ROAD.	G FORWARD RC	
12.5	FROM APPROVE PROCEED ALON	IG P29 OFFLOADING, PASS SHAYAMOYA, NEWLAND ND ROAD, CONNOR STREET, TURN LEFT TO ALEXAN	S, LOCKSLOY, V	DADING TOWARDS ESCOURT PASS UMTSHEZI HIGH SCHOOL, VEMBEZI TOWNSHIP ALONG P29 INTO MARTIN ROAD, HELLET ITO TAXI RANK OFFLOAD AND LOAD AND RETURN ALONG
	ALTERNATIVE R FROM P29 INTO	OUTE HARRY MILLER ROAD, ALBERT STREET, INTO PHILL	IP STREET AND	) ALONG ALEXANDRA STREET, INTO TAXI RANK.
12.6	FROM APPROVE	0050183 - ESTCOURT TO MABHALONINI ED TAXI RANK IN MABHALONINI, INTO AND ALONG R1 LEXANDRA STREET, INTO ALEXANDRA STREET TAX		MOND ROAD, LEFT INTO ALBERT STREET, RIGHT INTO PHILLIP TURN ALONG THE FORWARD ROUTE IN REVERSE.
12.7	FROM APPROVE	0050184 - ESIGODLWENI TO ESTCOURT ED TAXI RANK IN ESIGODLWENI, INTO R17, INTO AND LEXANDRA TAXI RANK AND RETURN ALONG FORWA		NTO LORNE STREET, INTO HARDING STREET, INTO ALEXANDRA IEVERSE.
12.8	2202EN2202EN0	0050197 - GCINUSIZI TO ESCOURT		
	SCHOOL, PROC			ND OFFLOADING TOWARDS ESCOURT PASS MTSHEZI HIGH INOR STREET, LEFT INTO ALEXANDRA STREET, INTO TAXI RANK
	ALTERNATIVE R	OUTE.		
		INTO HARRY MILLER ROAD, RIGHT INTO SUBWAY R NNK AND RETURN ALONG FORWARD ROTE IN REVER		O ALBERT STREET, LEFT INTO PHILLIP STREET INTO ALEXANDRA
	SETTING DOWN	AND PICKING UP PASSENGERS:		
	2. NARROWTEX	DRY ROAD R103 INTO CONNOR STREET INTO ALEXA INTO LOSKOP ROAD; TO BROOMCLIFFE ROAD; BANK ROAD.	ANDRA STREET	INTO TAXI RANK.

		transport	GAZETTE
		Transport	REGION: ALL
	AND A	Province of KwaZulu-Natal	
12.9	2202EN2202EN	00050198 - HLATHIKHULU TO ESCOURT	
	POLICE STATIC	N, TURN TO P29 LOADING ALONG THE ROU	5, INTO P391, ALONG D1240, PROCEED ALONG P28-9 VIA NHLALAKAHLE NTABAMHLOPHE ITE UP DUTCH GOODHOME, OFFLOADING ONLY ALONG P29 INTO MARTIN ROAD, HELLET TO ALEXANDRA STREET INTO TAXI RANK ESCOURT AND RETURN ALONG FORWARD ROUTE
	FROM APPROV	ED TAXI RANK IN HLATHIKHULU P170, INTO IREET RANK ESCOURT, DIRECT AND RETU	R103, INTO DRUMMOND ROAD, INTO ALBERT STREET INTO HARDING STREET, INTO RN .
	FROM APPROV	ED TAXI RANK IN HLATHIKHULU P171 INTO NDRA STREET INTO TAXI RANK ESCOURT A	R103, INTO P29, HARRY MILLER ROAD, SUBWAY ROAD, ALBERT STREET, PHILLIP STREET, ND RETURN.
	FROM APPROV		OIN P379, PASSING KWADLAMINI, KWANDABA, JOIN P29, PROCEED TO HARRY MILLER REET, ALEXANDRA STREET, INTO TAXI RANK ESCOURT. OFFLOADING, LOADING AND
	SETTING DOWN	N AND PICKING UP PASSENGERS:	
	2. NARROWTEX 3. MASONITE IN	TORY ROAD R103 INTO CONNOR STREET IN ( INTO LOSKOP ROAD; ITO BROOMCLIFFE ROAD; ITO BANK ROAD; AND ) BANK ROAD.	TO ALEXANDRA STREET INTO TAXI RANK.
12.10	2202EN2202EN	00050200 - ESCOURT TO HOSPITAL.	
			EET, LEFT INTO ALBERT STREET, RIGHT INTO DRUMMOND ROAD, INTO LORNE STREET 3, INTO LORNE STREET, INTO HARDING STREET, INTO ALEXANDRA STREET INTO THE TAXI
	OR		
		I RANK INTO ALEXANDRA STREET, LEFT INT JTE IN REVERSE.	O HARDING STREET, INTO THE R103 AND PROCEED TO COLITA AND RETURN ALONG THE
12.11	2202EN2202EN	00050201 - ESCOURT HOSTEL TO ESCOURT	
	DRUMMOND RO		GHT INTO HARDING STREET, LEFT INTO ALBERT STREET, INTO EXTENSION ROAD, INTO , LEFT INTO KEMPS ROAD AND PROCEED TO THE HOSTEL TAXI RANK AND RETURN ALONG
12.12	FROM APPROV	IE ROAD, OFFLOADING ONLY, PASS SHAYA	OADING AND OFFLOADING INTO EMTSHEZI HIGH SCHOOL AND TURN RIGHT INTO P29 MOYA, NEWLANDS, LOCKSLOY AND WEMBEZI, INTO MARTIN ROAD, HELLET ROAD, EXANDRA STREET INTO TAXI RANK AND RETURN THE FORWARD ROUTE IN REVERSE.
		D HARRY MILLER ROAD, SUBWAY ROAD, AL LOADING AND RETURN.	BERT STREET, PHILLIP STREET, ALONG ALEXANDRA STREET INTO TAXI RANK
		) HARRY MILLER ROAD, SUBWAY ROAD, AL LOADING AND RETURN.	BERT STREET, PHILLIP STREET, ALONG ALEXANDRA STREET INTO TAXI RANK
12.13	FROM MHUBHE AND TURN RIG TURN LEFT INT FROM MHUBHE	HT INTO P29 NTABAMHLOPHE ROAD, OFFL O ALEXANDRA STREET INTO TAXI RANK AN ENI ALONG P17, DALTON, LOADING AND OFI	FFLOADING ALONG THE WAY. PASS GREYSTONE, HILTON FARM, WEMBEZI OFFLOADING DADING, INTO MARTIN ROAD, HELLET ROAD, RICHMOND ROAD, CONNOR STREET, AND ID RETURN ALONG THE FORWARD ROUTE IN REVERSE. FLOADING ALONG THE WAY, PASS GREYSTONE, BLUE HAZE, INTO P29 NTABAMHLOPHE IET, AND TURN LEFT INTO ALEXANDRA STREET, INTO TAXI RANK, OFFLOADING, LOADING
		) HARRY MILLER ROAD, RIGHT INTO SUBW THE TAXI RANK AND RETURN.	AY ROAD, RIGHT INTO ALBERT STREET, LEFT INTO PHILLIP STREET, INTO ALEXANDRA
	FROM P29. INT AND RETURN.	O HARY MILLER ROAD, INTO SUBWAY ROAI	D,INTO ALBERT STREET INTO PHILLIPS STREET INTO ALEXANDRA STREET INTO TAXI RANK
12.14	2202EN2202EN	00050205 - MDWEBU TO ESCOURT	
	LOCHSLOY, WE		G D1382, LEFT INTO P29, PASS EMTSHEZI HIGH SCHOOL, SHAYAMOYA, NEWLANDS, , RICHMOND ROAD, CONNOR STREET, LEFT INTO ALEXANDRA STREET, INTO TAXI RANK
12.15	2202EN2202EN	00050206 - PHAPHAKHULU TO ESCOURT	
	LOADING AND	OFFLOADING AND TURN RIGHT INTO R74, II	SITTARIUS AVENUE, PHAPHAKHULU INTO R74, WEENEN ROAD AND LEFT TO ESIGODLWENI, NTO R103, INTO LORNE STREET, INTO HARDING STREET AND TURN RIGHT INTO LOADING AND RETURN ALONG THE FORWARD ROUTE IN REVERSE.

		transport		0 A 7 E T T E
ME		transport		GAZETTE
- Yh		Department:		LGKZNG47-2023-FEB
		Transport Province of KwaZulu-Natal		REGION: ALL
	and the State	Province of Kwazulu-Natai		
12.16		0050207 - SHAYAMOYA TO ESCOURT.		
	LOADING AND O	FFLOADING, PASS SHAYAMOYA, NEW	O BOSHI, INTO SHAYAMOYA A, INTO SHAYAMO ANDS, LOCHSLOY, WEMBEZI, OFFLOADING ON OAD, CONNOR STREET, INTO ALEXANDRA STRE IN REVERSE.	LY,
	ALTERNATIVE R	OUTE		
		HARRY MILLER ROAD, SUBWAY ROAD, THE FORWARD ROUTE IN REVERSE.	ALBERT STREET, ALONG ALEXANDRA STREET	INTO THE TAXI RANK AND
	SETTING DOWN	AND PICKING UP PASSENGERS:		
	STREET INTO T		INTO ALEXANDRA	
12.17	FROM APPROVE SCHOOL, INTO I HELLET ROAD, F	P29, NTABAMHLOPHE ROAD, OFFLOAD	ABA, MHLUNGWINI SCHOOL, A 1416, LOADING A NG ONLY PASS SHAYAMOYA, NEWLANDS, LOCI D TURN LEFT INTO ALEXANDRA STREET INTO T SE.	KSLOY, WEMBEZI INTO A MARTIN ROAD,
	ALTERNATIVE FROM P29 INTO AND RETURN.	HARRY MILLER ROAD, SUBWAY ROAD,	ALBERT STREET ALONG ALEXANDRA STREET,	INTO THE TAXI RANK, OFFLOADING, LOADING
12.18	2202EN2202EN0	0050210 - SOBABILI TO ESCOURT		
	EMTSHEZI HIGH	SCHOOL, SHAYAMOYA, NEWLANDS, LO	LONG D1241, LEFT INTO P29 NTABAMHLOPHE R OCHSLOY, WEMBEZI INTO MARTIN ROAD, HELLE I INTO ALEXANDRA STREET INTO THE TAXI RAM	
	ALTRERANTIVE	ROUTE		
	FROM P29 INTO RETURN.	HARRY MILLER ROAD, SUBWAY ROAD,	ALBERT STREET, PHILLIP STREET ALONG ALEX	ANDRA STREET INTO THE TAXI RANK AND
	SETTING DOWN	AND PICKING UP PASSENGERS:		
	STREET INTO T 2.NARROWTEX I	RY ROAD R103 INTO CONNOR STREET AXI RANK. NTO LOSKOP ROAD. O BROOMCLIFFE ROAD.	INTO ALEXANDRA	
	4.MASONITE INT 5.MOSAIC INTO I	O BANK ROAD.		
12.19	FROM APPROVE WAY. UP TO WE		AND TURN LEFT INTO P29 NTABAMHLOPHE RO RTIN ROAD, HELLET ROAD, RICHMOND ROAD, ( RWARD ROUTE IN REVERSE.	
12.20	FROM APPROVE STREET, LEFT IN ROAD, PROCEEI REVERSE ROUT ALTERNATIVE B. FROM KHWEZI U	ITO ALBERT STREET DROP/PICK ALON D STRAIGHT THEN RIGHT UNNAMED RO ES TO ESTCOURT TAXI RANK. ACKWARD ROUTE: INNMAED ROADS WITH PASSENGERS I	G LEFT LORNE STREET CROSSING THE BRIDGE AD TO KHWEZI DROPPING OFF PASSENGERS A	AND PICKING UP PASSENGERS ALONG ROAD IN
		ING PASSENGERS.		

	<b>transport</b> Department:         Transport         Province of KwaZulu-Natal		GAZETTE LGKZNG47-2023-FEB REGION: ALL
1)	Application Number: APP0150430	2)	Gazette Number: LGKZNG47-2023-FEB
3)	Applicant: DP MKIZE ID NO. 6208205570081 Association: BHEKITHEMBA TAXI ASSOCIATION	4)	Applicant Address: 49 JACARANDA CRESCENT ISIPINGO HILLS
5)	Existing Licence Holder: NOT APPLICABLE ID NO. NOT APPLICABLE	6)	4133 Existing Licence Holder Address: NOT APPLICABLE
7)	Type of application: NEW OPERATING LICENCE	8)	Operating Licence Number: LGKZN1203000493
9)	Vehicle Type: MINIBUS TAXI	10)	1 X 9-16 (SEATED) + 0 (STANDING)
11)	Region: NINGIZMU 2		
12.1	2206PX2209WC00049169 - SECTION CC TO ISIPINGO / PROSPECTON FROM CC SECTION TAXI RANK INTO SOUTH SPINAL ROAD, LEFT INT ALONG UMBUMBULU ROAD (M 35) AND PROCEED TO ISIPINGO OR PF IN REVERSE.	O 2104, LEFT IN ROSPECTON AS	NTO 2103 AND PROCEED TO M.R. 60 AND TURN LEFT INTO AND S PER ROUTES 6.1 OR 6.2 AND RETURN ALONG THE SAME ROUTE
12.2	2206PY238V1A00049170 - UMLAZI SECTIONAA TO ISIPINGO / PROSPE FROM AA SECTION TAXI RANK INTO DINIZULU GROOVE, RIGHT INTO LEFT INTO BOYI SIMELANE AVENUE, LEFT INTO MPONGELE LANE AN LEFT INTO 2103 TO MR 60 AND LEFT INTO UMBUMBULU ROAD (M 35).	BHUBESI LANE D PROCEED TO	SIMELANE DRIVE. ENTER SOUTH SPINAL ROAD, LEFT INTO 2104,
12.3	2206QF2209WC00049171 - UMLAZI SECTIONAA TO ISIPINGO FROM M 35, LEFT INTO OLD MAIN ROAD, LEFT INTO ALEXANDRA AVE AND RETURN ALONG THE SAME ROUTE IN REVERSE.	NUE, RIGHT IN	TO THOMAS AVENUE AND PROCEED TO ISIPINGO TAXI RANK C
12.4	2206QB2209WC00049173 - UMLAZI SECTIONZ TO PROSPECTON TO PROSPECTON PROCEED FROM M 35, LEFT INTO OLD MAIN ROAD PROSPECTON ROAD RIGHT INTO AVENUE EAST, RETURN AND TURN INTO JEFFELS ROAD AND PROCEED INTO OLD MAIN ROAD AND PROC	<b>RIGHT INTO P</b>	ROSPECTON ROAD AND PROCEED, LEFT INTO WILCOX ROAD,
12.5	238V1A238TB900049176 - M35 TO PROSPECTON ROAD FROM M35, LEFT INTO OLD MAIN ROAD, RIGHT INTO JEFFELS ROAD, AVENUE EAST, RETURN AND TURN RIGHT INTO PROSPECTON ROAD FORWARD ROUTE IN REVERSE.		
12.6	2206QB2209WC00049174 - UMLAZI SECTIONZ TO DURBAN.		
	FROM ABOVE SECTIONS AND GOES TO M35 WITH THE FOLLOWING F ROAD CONTINUE TO WILCOX ROAD TURN RIGHT OF PROSPECTION F OF MOORE ROAD TURN RIGHT OF WARWICK AVENUE GOES TO THE TURN WITH LEFT OF FIELD STREET ENTER WITH RIGHT OF VICTORIA	ROAD TURN LE RANK AT CITY	FT OF N2 CONTINUE TO M4 (INKOSI ALBERT LUTHULI), GOES LEFT MARKET ENTER WITH RIGHT OF WEST STREET ALIGHT ONLY,
	TO QUEEN STREET TAXI RANK, RIGHT OF ALBERT STREET, LEFT OF UMBILO ROAD / SARMA ROAD, EDWIN SWALES, RIGHT OF SOUTH CO WITH THE ABOVE ROUTE WHICH GOES TO UMLAZI. IN M4 (INKOSI ALBERT LUTHULI) TURN RIGHT OF WEST STREET, TUR RIGHT WITHQUEEN STRET AND GO TO RANK AT QUEEN STREET OR	AST ROAD, LE	FT OF HIMALAYAS ROARD, RIGHT OF M14 INTO N2 CONTINUE SSELS STREET, TURN RIGHT TO VICTORIA STREET, AND TURN
	OF PINE STREET, WE TURN TO LEFT CONTINUE WITH DEVIS LANE IN FROM QUEEN STREET TAXI RANK TURN LEFT OF GREY STREET CON AND CONTINUED TO N2 AND TURN LEFT TO PROSPECTION OFF RAM	THE RANK. ITINUE TO BRC IP ENTER WITH	AD STREET TURN RIGHT OF SMITH STREET CONTINUED TO M14,
	WILCOX ROAD, AND JOIN JEFFELS ROAD ENTER TO OLD MAIN ROAD AND TURN RIGHT OF UMBUMBULULU ROAD (M35) AND GOES TO UML SAVILLE STREET TURN RIGHT OF BROAD STREET AND WE RETURN R	AZI. IF WE STA	NRT AT DEVIS LANE TAXI RANK WE TURN LEFT AND GOES TO ENTIONED ABOVE.

		transport		GAZETTE
9		Department:		LGKZNG47-2023-FEB
4		Transport Province of KwaZulu-Natal		REGION: ALL
1)	Application Nun	nber: APP0150510	2)	Gazette Number: LGKZNG47-2023-FEB
3)	Applicant: BZ SI ID NO. 68102007 Association: BE		4)	Applicant Address: M 1436 NYALA RD KWAMASHU 4359
5)	Existing Licence ID NO. 63040659	e Holder: SG SIKHOSANA 975088	6)	Existing Licence Holder Address: 16 GALLATS RD WESTRIDGE, DURBAN KWAZULU-NATAL KWA-ZULU NATAL
7)	Type of applicat	ion: DECEASED TRANSFER AND NEW OPERATING	8)	4001 Operating Licence Number: LKNKZN0113575
9)	Vehicle Type: M		10)	1 X 9-16 (SEATED) + 0 (STANDING)
11)	Region: DURBA			
12.1		0053283 - DURBAN TO UMTATA		
	STREET, LEFT IN MOUNT FRERE,	NTO M4, JOINING SOUTHERN FREÈWAY, LEFT INTO N2, JOI QUMBU, TSOLO JUNCTION INTO BRIDGE ROAD UMTATA.		ST STREET, RIGHT INTO BROAD STREET, RIGHT INTO SMITH URN RIGHT TO WIMPY AND JOIN N2, PASSING MOUNT AYLIFF,
	NO PICKING OF	PASSENGERS ALONG THE WAY		
	PROCEED TO A	PPROVED TAXI RANK AT BROOK STREET (THEATRE LANE),		IN N2 INTO DURBAN JOINING SOUTHERN FREEWAY (M4) AND AND RETURN.
12.2	2206LS22024E10	0053285 - DURBAN TO KOKSTAD		
	INBOUND: FROM APPROVE STREET, LEFT II TAXI RANK	ED TAXI RANK IN BROOK STREET (THEATRE LANE), RIGHT I NTO M4 / JOINING SOUTHERN FREEWAY, LEFT INTO N2, JOI	NTO WE N R56 II	ST STREET, RIGHT INTO BROAD STREET, RIGHT INTO SMITH ITO HOPE STREET, TURN RIGHT INTO DOWER STREET, KOKSTAD
	NO PICKING OF	PASSENGERS ALONG THE WAY		
		ED TAXI RANK IN KOKSTAD, INTO DOWER STREET, INTO HO TAXI RANK AT BROOK STREET (THEATRE LANE), DIRECT AM		EET (R56), JOIN N2, INTO SOUTHERN FREEWAY (M4) AND PROCEED IRN.
12.3	2206LS22019O10	0053288 - DURBAN TO MATATIELE		
		NKMENT, LEFT M4, LEFT INTO N2 AGAIN JOINING R56, RIGH		T INTO WEST STREET, RIGHT INTO BROAD STREET, RIGHT INTO IMPY, PROCEED TO KOKSTAD (HOPE STREET), LEFT INTO
	NO PICKING OF	PASSENGERS ALONG THE WAY		
	SOUTHERN FRE	EWAY (M4) AND PROCEED TO APPROVED TAXI RANK AT TH		ET), PROCEED TOWARDS WIMPY, JOIN R56 AND INTO N2 JOINING LANE, DIRECT AND RETURN.
12.4		0053291 - DURBAN TO MOUNT FRERE		
	STREET, LEFT I	ED TAXI RANK IN BROOK STREET (THEATRE LANE), RIGHT I NTO M4 / SOUTHERN FREEWAY, LEFT INTO N2, JOIN R56, TU	NTO WE JRN RIG	ST STREET, RIGHT INTO BROAD STREET, RIGHT INTO SMITH HT TO WIMPY AND JOIN N2, PROCEED TO MOUNT FRERE.
	PROCEED TO A	ED TAXI RANK IN MOUNT FRERE, JOIN N2 TOWARDS WIMPY PPROVED TAXI RANK IN BROOK STREET (THEATRE LANE),		
12.5	2206LS2206LS00	0053292 - DURBAN TO MOUNT AYLIFF		
	STREET, LEFT I			ST STREET, RIGHT INTO BROAD STREET, RIGHT INTO SMITH HT TO WIMPY AND BACK TO JOIN N2, PROCEED TO MOUNT AYLIFF.
		ED TAXI RANK IN MOUNT AYLIFF, JOIN N2 TOWARDS WIMPY PPROVED TAXI RANK IN BROOK STREET (THEATRE LANE),		
12.6	2206LS2206LS00	0053294 - DURBAN TO MOUNT FLETCHER.		
				T INTO WEST STREET, LEFT INTO RUSSELL STREET, LEFT JOIN N3 RIGHT TO WIMPY INTO KOKSTAD, CEDARVILLE MATATIELE INTO
	NO PICKING UP	OF PASSENGERS ALONG THE WAY		
				INTO CEDARVILLE, INTO UMZIMKULU, INTO IXOPO TOWARDS RDS APPROVED TAXI RANK IN THEATRE LANE, DIRECT AND

		transport	GAZETTE
Q		Transport Province of KwaZulu-Natal	REGION: ALL
12.7	2206LS3202OR1	0053296 - DURBAN TO BUTTERWORTH	1
	STREET, LEFT IN		TRE LANE), RIGHT INTO WEST STREET, RIGHT INTO BROAD STREET, RIGHT INTO SMITH TO N2, JOIN R56, TURN RIGHT TO WIMPY, JOIN N2, PASSING MT. AYLIFF, MR. FRERE, QUMBU, TH.
	NO PICKING OF	PASSENGERS ALONG THE WAY	
			NDUTYWA, INTO MT. FRERE, INTO MT. AYLIFF, JOIN N2, TOWARDS WIMPY, JOIN R56 AND INTO O APPROVED TAXI RANK IN BROOK STREET (THEATRE LANE), DIRECT AND RETURN.
12.8		0053297 - DURBAN TO KING WILLIAMSTO	WN
	SMITH STREET,	LEFT INTO M4 / SOUTHERN FREEWAY, L	NTO THEATRE LANE, RIGHT INTO WEST STREET, RIGHT INTO BROAD STREET, RIGHT INTO EFT INTO N2, TURN RIGHT TO WIMPY, INTO N2, PROCEED TO MT. AYLIFF, MT. FRERE, QUMBU, TH, TURN RIGHT TO KOMGA, INTO KING WILLIAMSTOWN.
	NO PICKING OF	PASSENGERS ALONG THE WAY	
		, TOWARDS WIMPY, JOIN R56 AND INTO	NTO KOMGA, INTO BUTTERWORTH, IDUTYWA, PROCEED TO MT. FRERE, AND INTO MT. N2 JOINING SOUTHERN FREEWAY (M4) AND PROCEED TO APPROVED TAXI RANK IN THEATRE
12.9	FROM APPROVE SMITH STREET,		NTO THEATRE LANE, RIGHT INTO WEST STREET, RIGHT INTO BROAD STREET, RIGHT INTO EFT INTO N2, JOIN R56, TURN RIGHT TO WIMPY AND JOIN N2, PASSING MT. AYLIFF, MT. VA, BUTTERWORTH, EAST LONDON.
	NO PICKING UP	OF PASSENGERS ALONG THE WAY	
		IMPY, JOIN R56 AND INTO N2 JOINING S	G TOWARDS BUTTERWORTH, IDUTYWA INTO MTATA, INTO MT. FRERE, INTO AYLIFF AND JOIN DUTHERN FREEWAY (M4) AND PROCEED TO APPROVED TAXI RANK IN THEATRE LANE,
12.10		0053301 - DURBAN TO PORT ELIZABETH	
	SMITH STREET,	LEFT INTO M4 / SOUTHERN FREEWAY, L	NTO THEATRE LANE, RIGHT INTO WEST STREET, RIGHT INTO BROAD STREET, RIGHT INTO EFT INTO N2, TURN LEFT JOIN R56, TURN RIGHT TO WIMPY AND JOIN N2, PROCEED TO MT. ATA, IDUTYWA, BUTTERWORTH, EAST LONDON INTO PORT ELIZABETH
	OUTBOUND FROM APPROVE AND JOIN N2, TO LANE, DIRECT A	OWARDS WIMPY, JOIN R56 AND INTO N2	EAST LONDON, INTO BUTTERWORTH, IDUTYWA, PROCEED TO MT. FRERE, INTO MT. AYLIFF JOINING SOUTHERN FREEWAY (M4) AND PROCEED TO APPROVED TAXI RANK IN THEATRE
12.11	2206LS7201BZ10	0053303 - DURBAN TO BLOEMFONTEIN	
	STREET, LEFT I	NTO M4 / SOUTHERN FREEWAY, LEFT IN	RE LANE), RIGHT INTO WEST STREET, RIGHT INTO BROAD STREET, RIGHT INTO SMITH TO N2, JOIN R56, TURN RIGHT TO WIMPY, JOIN N2, PASSING MT. AYLIFF, MT. FRERE, QUMBU, OFIMUABA, JOIN N6, QUEENSTOWN INTO BLOEMFONTEIN
	AYLIFF AND JOI		QUEENSTOWN, JOIN N6, THEN JOIN R61, INTO MTATA, INTO MT. FRERE, PROCEED TO MT. NTO N2 JOINING SOUTHERN FREEWAY (M4) AND PROCEED TO APPROVED TAXI RANK IN
12.12		0053305 - DURBAN TO QUMBU	
			AD STREET, SMITH STREET, TURN RIGHT JOIN SOUTH COAST N2, STRAIGHT TO PORT FT MOUNT AYLIFF, MOUNT FRERE AND ENTER QUMBU TAXI RANK AND RETURN (DROP OFF
12.13	2206LS2206LS00	0053313 - DURBAN TO TSOLO.	
	FROM BEREA RA SHEPSTONE FR OFF ONLY).	ANK, JOIN WEST STREET TURN TO BRO EEWAY, JOIN KOKSTAD ROAD, TURN LE	AD STREET, SMITH STREET TURN RIGHT , JOIN SOUTH COAST N2, STRAIGHT TO PORT FT PASS MOUNT ALYIFF, MOUNT FRERE, QUMBU AND ENTER TSOLO AND RETURN (DROP

		ransport epartment: ansport rovince of KwaZulu-Natal		GAZETTE LGKZNG47-2023-FEB REGION: ALL
1)	Application Number	r: APP0150639	2)	Gazette Number: LGKZNG47-2023-FEB
3)	Applicant: AJ DLAM ID NO. 59121805640 Association: NOT A	081	4)	Applicant Address: B1999 MASAKHANE RD CHAPPEIS SECTION SUNDUMBILI 4491
5)	Existing Licence Ho ID NO. NOT APPLIC	older: NOT APPLICABLE ABLE	6)	Existing Licence Holder Address: NOT APPLICABLE
7)	Type of application	NEW OPERATING LICENCE	8)	Operating Licence Number: NOTAVAILABLE
9)	Vehicle Type: MIDIE	BUS	10)	1 X 28 (SEATED) + 4 (STANDING)
11)	Region: ETHEKWEN	NI AND ILEMBE		
12.1	B1999 MASAKHANE FROM HOME B1999 AND TURN RIGHT T( TURN RIGHT INTO U AND TURN TO SIYAN PROCEED STRAIGH	D BAMBANANI ROAD, TURN LEFT INTO SALVESHE ROAL IMBILO ROAD, TURN LEFT INTO SIYAKHULA ROAD, PICH /IKELA ROAD, PICK AND PROCEED AND TURN LEFT INT	D PICK UP K UP AND FO PHUMU FT PASS	FINTO ROAD 86 OMPANZA RESIDENCE PICK UP AND PROCEED PROCEED TO ISLAND SECTION, TURN LEFT TO UMVEMVE ROAD TURN MASUMBA ROAD, RIGHT INTO BUMBANANI ROAD PROCEED JLA ROAD TURN INTO SANDONI GRANGE TURN LEFT INTO P 459, ROMAN CATHOLIC CHURCH TO DROP OFF MARSETHA PRIMARY SAME ROUTE TO PARK.

2	transport       Department:       Transport       Province of KwaZulu-Natal		GAZETTE LGKZNG47-2023-FEB REGION: ALL
1)	Application Number: APP0150693	2)	Gazette Number: LGKZNG47-2023-FEB
3)	Applicant: NP NGCOBO ID NO. 5001125691082 Association: ENGONYAMENI TAXI OWNERS ASSOCIATION	4)	Applicant Address: 52 BAYVIEW ROAD BLUFF DURBAN 4052
5)	Existing Licence Holder: NOT APPLICABLE ID NO. NOT APPLICABLE	6)	Existing Licence Holder Address: NOT APPLICABLE
7)	Type of application: NEW OPERATING LICENCE	8)	Operating Licence Number: LGKZN1103000783
9)	Vehicle Type: MINIBUS TAXI	10)	1 X 9-16 (SEATED) + 0 (STANDING)
11)	Region: NINGIZMU 1		
12.1	21004R2209WC00049709 - ENGONYAMENI TO ISIPINGO FROM AN APPROVED RANK ON ROAD P725, INTO AND ALONG D1031, LEI ALONG THE WAY),LEFT INTO P725 INTO MANGOSUTHU HIGHWAY, RIGHT ALEXANDER AVENUE, INTO ALEXANDER AVENUE TAXI RANK, ISIPINGO A RIGHT INTO CHURCH LANE, LEFT INTO OLD MAIN ROAD AND PROCEED REVERSE. 2206LS21004R00049710 - CONDITIONS:	INTO PRIN	ICE MCAIZENI DRIVE, RIGHT INTO OLD MAIN ROAD, RIGHT INTO
12.2	1. PASSENGERS MAY BE PICKED UP AND/ OR SET DOWN ONLY AT DESIG	GNATED TA	XI RANKS OR TAXI STOPS, WHICH SHALL EXCLUDE BUS STOPS.
	2. ON THE INBOUND TRIP TO ISIPINGO, NO PASSENGERS MAY BE PICKE THE ALEXANDER AVENUE TAXI RANK.	D UP EN R	DUTE FROM ENTERING MANGOSUTHU HIGHWAY UNTIL REACHING
	3. ON THE RETURN TRIP TO ENGONYAMENI, NO PASSENGERS MAY BE S	BET DOWN	
	<ol> <li>ON THE RETURN TRIP TO ENGONYAMENI, NO PASSENGERS MAY BE S</li> <li>ENTRY OR RANKING ON PRIVATE PROPERTY IS NOT PERMITTED WITH MUST BE SUPPLIED TO THE BOARD.</li> </ol>		UNTIL REACHING P 225.
	4. ENTRY OR RANKING ON PRIVATE PROPERTY IS NOT PERMITTED WITH	HOUT THE	UNTIL REACHING P 225. WRITTEN PERMISSION OF THE LANDLORD, A COPY OF WHICH I A COMMON ROUTE AS CONTEMPLATED BY SECTION 88(2)(B) OF
	<ol> <li>4. ENTRY OR RANKING ON PRIVATE PROPERTY IS NOT PERMITTED WITH MUST BE SUPPLIED TO THE BOARD.</li> <li>5. WITHOUT HAVING ENTERED INTO AN AGREEMENT WITH OTHER OPEF ACT 22 OF 2000, THE PICKING UP OR SETTING DOWN OF PASSENGERS OF</li> </ol>	HOUT THE Y RATORS ON ON SUCH F	UNTIL REACHING P 225. WRITTEN PERMISSION OF THE LANDLORD, A COPY OF WHICH I A COMMON ROUTE AS CONTEMPLATED BY SECTION 88(2)(B) OF OUTE ARE NOT PERMITTED . A COPY OF SUCH AGREEMENT MUST BE ACCOMODATED IN THE DERMACATED AREA MAY OCCUPY THE
	<ul> <li>4. ENTRY OR RANKING ON PRIVATE PROPERTY IS NOT PERMITTED WITH MUST BE SUPPLIED TO THE BOARD.</li> <li>5. WITHOUT HAVING ENTERED INTO AN AGREEMENT WITH OTHER OPEF ACT 22 OF 2000, THE PICKING UP OR SETTING DOWN OF PASSENGERS OF BE SUPPLIED TO THE BOARD.</li> <li>6.AT RANK WHETHER ON - STREET OR OFF - STREET, ONLY THE TAXIS TO A STREET OR OFF - STREET.</li> </ul>	HOUT THE Y RATORS ON DN SUCH F THAT CAN B ILDING ARE RESPECT (	UNTIL REACHING P 225. WRITTEN PERMISSION OF THE LANDLORD, A COPY OF WHICH I A COMMON ROUTE AS CONTEMPLATED BY SECTION 88(2)(B) OF OUTE ARE NOT PERMITTED . A COPY OF SUCH AGREEMENT MUST BE ACCOMODATED IN THE DERMACATED AREA MAY OCCUPY THE EAS.
	<ol> <li>4. ENTRY OR RANKING ON PRIVATE PROPERTY IS NOT PERMITTED WITH MUST BE SUPPLIED TO THE BOARD.</li> <li>5. WITHOUT HAVING ENTERED INTO AN AGREEMENT WITH OTHER OPEF ACT 22 OF 2000, THE PICKING UP OR SETTING DOWN OF PASSENGERS OF BE SUPPLIED TO THE BOARD.</li> <li>6. AT RANK WHETHER ON - STREET OR OFF - STREET, ONLY THE TAXIS T RANK, EXCESS VEHICLES MUST HOLD ELSEWHERE AT DESIGNATED HO 7. RANK PERMITS OR LETTERS OF AUTHORITY MUST BE PRODUCED IN</li> </ol>	HOUT THE Y RATORS ON DN SUCH F HAT CAN E LDING ARE RESPECT C DNS. CT TO THE SPIRE THA SPIRE THA	UNTIL REACHING P 225. WRITTEN PERMISSION OF THE LANDLORD, A COPY OF WHICH I A COMMON ROUTE AS CONTEMPLATED BY SECTION 88(2)(B) OF OUTE ARE NOT PERMITTED . A COPY OF SUCH AGREEMENT MUST BE ACCOMODATED IN THE DERMACATED AREA MAY OCCUPY THE FAS. OF ALL RANKS IN MUNICIPAL AREAS, IN PARTICULAR MAJOR CONDITION THAT IT HAS BEEN APPROVED AND ALLOCATED IN T THE ROUTE OR PORTION THEREOF WILL, OR HAS CAUSED NFORMATION SUPPLIED TO THE BOARD OR AS A RESULT OF AN

		<b>transport</b> Department: Transport Province of KwaZulu-Natal		GAZETTE LGKZNG47-2023-FEB REGION: ALL
1)	Application Nun	<b>ber:</b> APP0150487	2)	Gazette Number: LGKZNG47-2023-FEB
3)	Applicant: BP KI ID NO. 98121008 Association: NC	22088	4)	Applicant Address: 160 BHEJANE STREET GLENCOE 2930
5)	Existing Licence ID NO. NOT APP	• Holder: NOT APPLICABLE LICABLE	6)	Existing Licence Holder Address: NOT APPLICABLE
7)	Type of applicat	ion: NEW OPERATING LICENCE	8)	Operating Licence Number: NOTAVAILABLE
9)	Vehicle Type: M	NIBUS	10)	1 X 15 (SEATED) + 0 (STANDING)
11)	Region: UTHUK	ELA		
12.1	1606 BHEJANE S HOME 1606 BHE HOUSE NO.1592 HOUSE NO.337 F PROCCED TO N PROCCED TO N PROCCED TO N TOWN TO OFF L SECOND LOAD O PICK UP 1 CHILL CHILDREN PROO HOUSS NO.1350	TAKE 1 CHILD PROCCED TO NDUMENI STREET HOU PROCCED TO MPETSHISI HOME NO. 1524 PICK UP 2 C JANGANE STREET HOUSE NO.3233 PICK UP 1 CHILD BHELE STREET HOUSE NO.3164 PICK UP 1 CHILD PRO OAD 14 CHILDREN AT BIGGARSBERG PRIMARY SCH COMING FROM TOWN TO THE LOCATION PROCCED T 0, HOUSE NO.1434 PICK UP 1 CHILD, HOUSE NO.1467 CCED TO GUGULETHU HOUSE NO.1434 PICK UP 2 CHILD PICK UP 1 CHILD HOUSE NO.1345 PICK UP 2 CHILDR	SE NO.226 PICK HILDREN, HOUS ,CHAKIDE HOUS OCCED TO MTH OOL. TO KHUMALO ST PICK UP 1 CHIL IILDREN PROCC EN PROCCED T	ZI STREET PROCCED TO TURN RIGHT TO JOIN KHUMALO STREET CUP 1 CHILD PROCCED TO ZANZELE STREET PICK UP 1 CHILD SE NO.1277 PICK UP 1 CHILD, HOUSE NO.1417 PICK UP 1 CHILD SENO.757 PICK UP 1 CHILD, HOUSE NO.158 PICK UP 2 CHILDREN OMBO HOUSE NO.1631 PICK UP 1 CHILD PROCCED TO GLENCOE TREET HOUSE NO. 1592 PICK UP 2 CHILDREN, HOUSE NO.1588 D PROCCED TO THEMBA STREET HOUSE NO.144 PICK UP 2 IED TO NINGIZIMU STREET HOUSE NO.1367 PICK UP 1 CHILD, O SIYATHUTHUKA HOUSE NO.1515 PICK UP 1 CHILD PROCCED TO OFF LOAD 15 CHILDREN AT GLENCOE PRIMARY SCHOOL.

		<b>transport</b> Department: Transport Province of KwaZulu-Natal		GAZETTE LGKZNG47-2023-FEB REGION: ALL
1)	Application Nun	nber: APP0150758	2)	Gazette Number: LGKZNG47-2023-FEB
3)	Applicant: SS SI ID NO. 90040454 Association: NC	18087	4)	Applicant Address: P.O BOX 1287 DUNDEE 3000
5)	Existing Licence ID NO. NOT APP	• Holder: NOT APPLICABLE LICABLE	6)	Existing Licence Holder Address: NOT APPLICABLE
7)	Type of applicat	ion: NEW OPERATING LICENCE	8)	Operating Licence Number: NOTAVAILABLE
9) 11)	Vehicle Type: M Region: UTHUK		10)	1 X 4 (SEATED) + 0 (STANDING)
12.1	KZPRERC290296	8 - DUNDEE TO POINT WITHIN 50KM RADIUS STA	NDARD ROUTE ST	ARTING FROM HOME 85 MCKENZIE STREET, DUNDEE 3000.

	<b>transport</b> Department:         Transport         Province of KwaZulu-Natal		GAZETTE LGKZNG47-2023-FEB REGION: ALL
1)	Application Number: APP0150795	2)	Gazette Number: LGKZNG47-2023-FEB
3)	Applicant: JZ MNGOMA ID NO. 6602055552084 Association: ENGONYAMENI TAXI OWNERS ASSOCIATION	4)	Applicant Address: 1400 BOROUGH ROAD MAYVILLE CATO MANOR 4091
5)	Existing Licence Holder: NOT APPLICABLE ID NO. NOT APPLICABLE	6)	Existing Licence Holder Address: NOT APPLICABLE
7)	Type of application: NEW OPERATING LICENCE	8)	Operating Licence Number: LGKZN1103000147
9)	Vehicle Type: MINIBUS TAXI	10)	1 X 9-16 (SEATED) + 0 (STANDING)
11)	Region: NINGIZMU 1		
12.1	21004R2209WC00049709 - ENGONYAMENI TO ISIPINGO FROM AN APPROVED RANK ON ROAD P725, INTO AND ALONG D103 ALONG THE WAY),LEFT INTO P725 INTO MANGOSUTHU HIGHWAY, R ALEXANDER AVENUE, INTO ALEXANDER AVENUE TAXI RANK, ISIPIN RIGHT INTO CHURCH LANE, LEFT INTO OLD MAIN ROAD AND PROCE REVERSE.	RIGHT INTO PRIN	ICE MCAIZENI DRIVE, RIGHT INTO OLD MAIN ROAD, RIGHT INTO IN INTO AND ALONG ALEXANDER AVENUE, INTO THOMAS AVENUE

		<b>transport</b> Department: Transport Province of KwaZulu-Natal		GAZETTE LGKZNG47-2023-FEB REGION: ALL
1)	Application Num	ber: APP0150798	2)	Gazette Number: LGKZNG47-2023-FEB
3)	Applicant: BI SI ID NO. 47062004 Association: KLI		4)	Applicant Address: PO BOX 2866 LADYSMITH 3370
5)	Existing Licence ID NO. NOT APP	Holder: NOT APPLICABLE LICABLE	6)	Existing Licence Holder Address: NOT APPLICABLE
7)	Type of applicat	ion: NEW OPERATING LICENCE	8)	Operating Licence Number: NOTAVAILABLE
9)	Vehicle Type: M	NIBUS	10)	1 X 15 (SEATED) + 0 (STANDING)
11)	Region: UTHUK	ELA		
12.1	1       2202DH2100BF00051106 - EZAKHENI TO LADYSMITH/EMNAMBITHI         INBOUND.       FROM APPROVED TAXI RANK AT SECTION E SUPERMARKET, CHIEF LUTHULI STREET TURN RIGHT INTO MOSES MABIDA STREET, TURN LEFT INTO P333 ROAD, TURN RIGHT INTO PIETERS ROAD, TURN LEFT TO HELPMEKAAR ROAD, DANSKRAAL LOAD AND OFFLOAD, PROCEED TO HELPMEKAAR ROAD, TURN LEFT INTO NEWCASTLE ROAD AND TURN LEFT INTO THOMPSON ROAD, ILLING ROAD LOAD AND OFFLOAD, TURN RIGHT INTO ALFRED STREET, TURN LEFT INTO CRAWSHAW ROAD INTO LYELL STREET TURN LEFT INTO LYELL STREET, ALTERNATIVELY, PROCEED ALONG ALFRED STREET TURN LEFT INTO MURCHISON STREET OFFLOAD ALONG MURCHISON AND TURN LEFT INTO KING STEED AND LEFT INTO LYELL STREET TAXI RANK.         OUTBOUND.       FROM ILLING ROAD TAXI RANK, TURN RIGHT INTO ALFRED STREET, TURN RIGHT INTO ALFRED STREET, TURN RIGHT INTO DRIEFONTEIN ROAD, FROM ILLING ROAD TAXI RANK.			
12.2	INBOUND. FROM SECTION MADIBA, TURN F OR FROM SECTION	IIGHT INTO RHOLİHLANHLA ROAD, ALONG RHOLIHLAN	T INTO MOSES IHLA INTO PIE URN RIGHT IN	ITO MOSES MADIBA STREET, ALONG MOSES MADIBA STREET,

		<b>transport</b> Department: Transport Province of KwaZulu-Natal		GAZETTE LGKZNG47-2023-FEB REGION: ALL
1)	Application Nun	nber: APP0150800	2)	Gazette Number: LGKZNG47-2023-FEB
3)	Applicant: SE G ID NO. 89111855 Association: KL		4)	Applicant Address: P.O BOX 3827 LADYSMITH 3391
5)	Existing Licence ID NO. NOT APF	e Holder: NOT APPLICABLE PLICABLE	6)	Existing Licence Holder Address: NOT APPLICABLE
7)	Type of applicat	ion: NEW OPERATING LICENCE	8)	Operating Licence Number: NOTAVAILABLE
9)	Vehicle Type: M	INIBUS	10)	1 X 15 (SEATED) + 0 (STANDING)
11)	Region: UTHUK	ELA		
12.1	1       2202DH2100BF00051106 - EZAKHENI TO LADYSMITH/EMNAMBITHI         INBOUND.       FROM APPROVED TAXI RANK AT SECTION E SUPERMARKET, CHIEF LUTHULI STREET TURN RIGHT INTO MOSES MABIDA STREET, TURN LEFT INTO P333 ROAD, TURN RIGHT INTO PIETERS ROAD, TURN LEFT TO HELPMEKAAR ROAD, DANSKRAAL LOAD AND OFFLOAD, PROCEED TO HELPMEKAAR ROAD, TURN LEFT INTO NEWCASTLE ROAD AND TURN LEFT INTO THOMPSON ROAD, ILLING ROAD LOAD AND OFFLOAD, TURN RIGHT INTO ALFRED STREET, TURN LEFT INTO CRAWSHAW ROAD INTO LYELL STREET TURN LEFT INTO LYELL STREET, ALTERNATIVELY, PROCEED ALONG ALFRED STREET TURN RIGHT INTO AURCHISON STREET OFF LOAD ALONG MURCHISON AND TURN LEFT INTO KING STEED AND LEFT INTO LYELL STREET AND TURN RIGHT INTO LYELL STREET TAXI RANK.         OUTBOUND.       FROM ILLING ROAD TAXI RANK, TURN RIGHT INTO ALFRED STREET, TURN RIGHT INTO NEWCASTLE ROAD N11, TURN LEFT INTO DRIEFONTEIN ROAD, TURN RIGHT INTO D287 ROAD ALONG D287 OFFLOAD AND LOAD, TURN RIGHT INTO SIDAKENI BURFORD TAXI RANK.			
12.2	-	DFFLOAD AT APPROVED AREAS ONLY. 0051107 - EZAKHENI E SECTION TO PIETERS INDUSTRIA	L AREA.	
	MADIBA, TURN F OR	RIGHT INTO RHOLİHLANHLA ROAD, ALONG RHOLIHLANH	ila into pie	
		E SUPERMARKET, CHIEF ALBERT LUTHULI STREET, TU D P333 ROAD, ALONG P333 ROAD, INTO PIETERS INDUS		ITO MOSES MADIBA STREET, ALONG MOSES MADIBA STREET,

	<b>transport</b> Department: Transport Province of KwaZulu-Natal		GAZETTE LGKZNG47-2023-FEB REGION: ALL
Application Num	ber: APP0150803	2)	Gazette Number: LGKZNG47-2023-FEB
ID NO. 74060204	24083	4)	Applicant Address: PO BOX 2229 LADYSMITH 3370
		6)	Existing Licence Holder Address: NOT APPLICABLE
Type of applicat	ion: NEW OPERATING LICENCE	8)	Operating Licence Number: NOTAVAILABLE
Vehicle Type: M	NIBUS	10)	1 X 15 (SEATED) + 0 (STANDING)
Region: UTHUK	ELA		
<ul> <li>2202DH2100BF00051129 - UMBULWANE TO LADYSMITH / LYELL STREET TAXI RANK</li> <li>INBOUND FROM TSAKANE TAXI RANK COMMUNITY HALL, TURN RIGHT INTO TSAKANE ROAD TURN RIGHT INTO MADIBA ROAD INTO CEMETRY ROAD, TURN LEFT INTO ILLING ROAD, OFFLOAD AND LOAD AND TURN INTO ALFRED STREET, TURN LEFT INTO CRAWSHAW ROAD AND TURN INTO LYLL STREET TAXI RANK.</li> <li>ALTERNATIVELY, FROM ALFRED STREET TURN LEFT INTO MURCHISON STREET, TURN LEFT INTO KING STREET TURN INTO LYLL STREET TAXI RANK.</li> <li>OUTBOUND FROM TSAKANE TAXI RANK COMMUNITY HALL, TURN LEFT INTO TSAKANE ROAD, TURN LEFT INTO PIETERS, TURN LEFT INTO WESTERN GATE INDUSTRIAL AREA IN PIETERS, TURN LEFT INTO BLUE STREET, TURN RIGHT INTO PIETERS TAXI RANK.</li> <li>ALTERNATIVELY, FROM PIETERS ROAD TURN LEFT INTO BLUE STREET, TURN RIGHT INTO PIETERS INDISTRIAL AREAS IN PIETERS, TURN LEFT INTO</li> </ul>			
	Type of applicat: Existing Licence ID NO. 74060204 Association: KLI Existing Licence ID NO. NOT APP Type of applicat Vehicle Type: MI Region: UTHUKI 2202DH2100BF00 INBOUND FROM TSAKANE LEFT INTO ILLING TAXI RANK. ALTERNATIVELY RANK. OUTBOUND FROM TSAKANE INDUSTRIAL ARE ALTERNATIVELY	Department: Transport         Province of KwaZulu-Natal         Application Number: APP0150803         Applicant: J NDABA ID NO. 7406020424083         Association: KLIPRIVER TAXI ASSOCIATION         Existing Licence Holder: NOT APPLICABLE ID NO. NOT APPLICABLE         Type of application: NEW OPERATING LICENCE         Vehicle Type: MINIBUS         Region: UTHUKELA         2202DH2100BF00051129 - UMBULWANE TO LADYSMITH / LYELL STREE         INBOUND FROM TSAKANE TAXI RANK COMMUNITY HALL, TURN RIGHT INTO TSA LEFT INTO ILLING ROAD, OFFLOAD AND LOAD AND TURN INTO ALFRE TAXI RANK.         ALTERNATIVELY, FROM ALFRED STREET TURN LEFT INTO MURCHISO RANK.         OUTBOUND FROM TSAKANE TAXI RANK COMMUNITY HALL, TURN LEFT INTO MURCHISO RANK.         OUTBOUND FROM TSAKANE TAXI RANK COMMUNITY HALL, TURN LEFT INTO MURCHISO RANK.	Department: Transport Province of KwaZulu-Natal         Application Number: APP0150803       2)         Applicant: J NDABA       4)         ID NO. 7406020424083       4)         Association: KLIPRIVER TAXI ASSOCIATION       6)         Existing Licence Holder: NOT APPLICABLE       6)         ID NO. NOT APPLICABLE       6)         Vehicle Type: MINIBUS       10)         Region: UTHUKELA       10)         Region: UTHUKELA       10)         Region: UTHUKELA       10)         RANK.       ALTERNATIVELY, FROM ALFRED STREET TURN RIGHT INTO TSAKANE ROAD, T NAK.         OUTBOUND       FROM TSAKANE TAXI RANK COMMUNITY HALL, TURN RIGHT INTO TSAKANE ROAD, T NAK.         OUTBOUND       FROM TSAKANE TAXI RANK COMMUNITY HALL, TURN LEFT INTO MURCHISON STREET, TURANK.         ALTERNATIVELY, FROM ALFRED STREET TURN LEFT INTO MURCHISON STREET, TURANK.         ALTERNATIVELY, FROM PIETERS ROAD TURN LEFT INTO BLUE STREET, TURN RIGHT INTO F         ALTERNATIVELY, FROM PIETERS ROAD TURN LEFT INTO P333 ROAD, TURN RIGHT

		<b>transport</b> Department: Transport Province of KwaZulu-Natal		GAZETTE LGKZNG47-2023-FEB REGION: ALL
1)	Application Nun	nber: APP0150804	2)	Gazette Number: LGKZNG47-2023-FEB
3)	Applicant: BP M ID NO. 71040805 Association: KL		4)	Applicant Address: PO BOX 252 LADYSMITH 3370
5)	Existing Licence ID NO. NOT APF	e Holder: NOT APPLICABLE LICABLE	6)	Existing Licence Holder Address: NOT APPLICABLE
7)	Type of applicat	ion: NEW OPERATING LICENCE	8)	Operating Licence Number: NOTAVAILABLE
9)	Vehicle Type: M		10)	1 X 15 (SEATED) + 0 (STANDING)
11)	Region: UTHUK	ELA		
12.1	2202DJ2100BF00	0051124 - HOBSLAND TO LADYSMITH / LYELL STREET TAX	I RANK.	
	INBOUND.			
	FROM APPROVED TAXI RANK D 343 ROAD, ALONG D343 ROAD, LOAD AND OFF LOAD PASSENGERS, ALONG D343 ROAD, EMHLANGANYELWA, TURN OFF, LOAD AND OFF LOAD D343 ROAD NGOJE, TURN OFF, LOAD AND OFF LOAD ALONG D343 ROAD KWA-MANZINI TURN OFF, LOAD AND OFF LOAD ALONG D343 ROAD INTO HYDEPARK ROAD, OFF LOAD ONLY, ALONG HYDE PARK INTO DIAMOND ROAD, ALONG DIAMOND ROADS, OFF LOAD ONLY, ALONG DIAMOND ROAD, TURN LEFT INTO EGERTON ROAD ALONG, TURN RIGHT INTO MURCHISON STREET, TURN LEFT INTO ALEXANDER STREET, ALONG ALEXANDRA STREET TURN RIGHT INTO LYELL STREET AND TURN LEFT INTO APPROVED TAXI RANK IN OK.			
	OUTBOUND.			
	ALBERT STREET ROAD, INTO D34	Γ, TURN RIGHT INTO MURCHISON STREET, TURN LEFT INT	TO EGERT	ALONG LYELL STREET, INTO CRAWSHAW ROAD, TURN LEFT INTO ON ROAD, TURN RIGHT INTO DIAMOND ROAD, INTO HYDE PARK 43 ROAD, TURN OFF NGOJE, LOAD AND OFFLOAD D343, TURN OFF AXI RANK AT HOBSLAND.

		<b>transport</b> Department: Transport Province of KwaZulu-Natal		GAZETTE LGKZNG47-2023-FEB REGION: ALL
1)	Application Num	<b>ber:</b> APP0150807	2)	Gazette Number: LGKZNG47-2023-FEB
3)	Applicant: TI MC ID NO. 88091253 Association: KL		4)	Applicant Address: P.O BOX2372 LADYSMITH 3370
5)	Existing Licence ID NO. NOT APP	• Holder: NOT APPLICABLE LICABLE	6)	Existing Licence Holder Address: NOT APPLICABLE
7)	Type of applicat	ion: NEW OPERATING LICENCE	8)	Operating Licence Number: NOTAVAILABLE
9)	Vehicle Type: M	INIBUS	10)	1 X 15 (SEATED) + 0 (STANDING)
11)	Region: UTHUK	ELA		
12.1	1       2202DH2202DH00052785 - ST.CHADS TO LADYSMITH/LYELL STREET TAXI RANK         INBOUND:       FROM ST CHADS BUS TERMINUS, ALONG ST.CHADS ROAD TURN LEFT INTO HELPMEKAAR ROAD TO DANSKRAAL LOAD AND OFFLOAD ALONG HELPMEKAAR ROAD TURN LEFT INTO NEWCASTLE ROAD ALONG NEWCASTLE ROAD TURN LEFT INTO THOMPSON ROAD, ALONG THOMPSON ROAD INTO LILING ROAD LOAD AND OFFLOAD, ALONG ILLING ROAD TURN RIGHT INTO ALFRED STREET ALONG ALFRED STREET TURN LEFT INTO CRAWSHAW ROAD INTO LYELL STREET ALONG LYELL STREET TURN LEFT INTO LYELL STREET TAXI RANK.         OUTBOUND:       FROM LYELL STREET TAXI RANK, TURN LEFT INTO QUEEN STREET ALONG QUEEN STREET TURN RIGHT INTO LYELL STREET, ALONG LYELL STREET INTO ROAD INTO NEWCASTLE ROAD, ALONG NEWCASTLE ROAD TURN RIGHT INTO LYELL STREET, ALONG LYELL STREET INTO RIGHT INTO LYELL STREET, ALONG LYELL STREET INTO RIGHT INTO HELPMEKAAR ROAD ALONG HELPMEKAAR ROAD         INTO CRAWSHAW ROAD INTO NEWCASTLE ROAD, ALONG NEWCASTLE ROAD TURN RIGHT INTO HELPMEKAAR ROAD ALONG HELPMEKAAR ROAD TURN RIGHT INTO ST.CHADS ROAD OFFLOAD AND LOAD INTO ST.CHADS BUS TERMINUS.			

		<b>transport</b> Department: Transport Province of KwaZulu-Natal		GAZETTE LGKZNG47-2023-FEB REGION: ALL
1)	Application Nun	<b>1ber:</b> APP0150808	2)	Gazette Number: LGKZNG47-2023-FEB
3)	Applicant: ME M ID NO. 68050855 Association: KL		4)	Applicant Address: P O BOX 2253 LADYSMITH KWAZULU-NATAL
				3370
5)	Existing Licence ID NO. NOT APP	Benote Holder: NOT APPLICABLE	6)	Existing Licence Holder Address: NOT APPLICABLE
7)	Type of applicat	ion: NEW OPERATING LICENCE	8)	Operating Licence Number: NOTAVAILABLE
9)	Vehicle Type: M	INIBUS	10)	1 X 15 (SEATED) + 0 (STANDING)
11)	Region: UTHUK	ELA		
12.1	2202DH2202DH0	0051131 - 30.WASBANK TO LADYSMITH / ILLING ROA	AD TAXI RANK.	
	INBOUND.			
	FROM APPROVED TAXI RANK IN WASBANK, TURN LEFT INTO P33 ROAD, TURN LEFT INTO R602 ROAD, TURN LEFT INTO NEWCASTLE N11, LOAD AND OFF LOAD PASSENGERS AT APPROVED AREAS, INTO MATIWANE STATION TURN OFF, LOAD AND OFF LOAD PASSENGERS, PROCEED BY NEWCASTLE ROAD N11, ENDAKANE TURN OFF, LOAD AND OFF LOAD PASSENGERS, TURN RIGHT INTO ALFRED STREET, TURN LEFT INTO CRAWSHAW ROAD, INTO LYELL STREET, TURN LEFT INTO LYELL STREET TAXI RANK OPPOSITE OK'S AND BACK TO ILLING ROAD TAXI RANK.			
	OUTBOUND.			
	FROM ILLING RO		O THOMPSON RO	FRED STREET, TURN RIGHT INTO NEWCASTLE ROAD N11 OR DAD, TURN RIGHT INTO NEWCASTLE ROAD, N11 TURN RIGHT INTO 33 ROAD, TURN RIGHT INTO WASBANK TAXI RANK.

		<b>transport</b> Department: Transport Province of KwaZulu-Natal		GAZETTE LGKZNG47-2023-FEB REGION: ALL
1)	Application Nun	nber: APP0150809	2)	Gazette Number: LGKZNG47-2023-FEB
3)	Applicant: VE K ID NO. 52051557 Association: KL		4)	Applicant Address: P.O BOX 496 LADYSMITH 3370
5)	Existing Licence ID NO. NOT APP	e Holder: NOT APPLICABLE PLICABLE	6)	Existing Licence Holder Address: NOT APPLICABLE
7)	Type of applicat	ion: NEW OPERATING LICENCE	8)	Operating Licence Number: NOTAVAILABLE
9)	Vehicle Type: M	INIBUS	10)	1 X 15 (SEATED) + 0 (STANDING)
11)	Region: UTHUK	ELA		
12.1	A INBOUND: FROM EZAKHENI TAXI RANK AT SHAKA STREET, ALONG SHAKA STREET TURN INTO P325 LOAD AND OFFLOAD, ALONG P325 TURN LEFT INTO HELPMEKAAR ROAD LOAD AND OFFLOAD INTO DANSKRAAL LOAD AND OFFLOAD, ALONG HELPMEKAAR ROAD TURN LEFT INTO NEWCASTLE ROAD, TURN LEFT INTO THOMPSON ROAD INTO ILLING ROAD LOAD AND OFFLOAD ALONG ILLING ROAD TURN RIGHT INTO ALFRED STREET TURN LEFT INTO CRAWSHAW ROAD INTO LYEEL STREET, TURNRIGHT INTO LYELL STREET TAXI RANK.OR PROCEED ALONG ALFRED STREET, TURN LEFT INTO MURCHISON STREET OFFLOAD ALONG MURCHISON TURN LEFT INTO KING STREET TURN LEFT INTO LYELL STREET AND TURN RIGHT INTO LYELL STREET TAXI RANK. B. OUTBOUND: FROM LYELL STREET TAXI RANK TURN LEFT INTO QUEEN STREET, TURN RIGHT INTO LYELL STREET ALONG LYEEL STREET INTO CRASHSHAW ROAD ALONG CRAWSHAW ROAD INTO NEWCASTLE ROAD ALONG NEWCASTLE ROAD TURN RIGHT INTO HELPMEKAAR ROAD ALONG HELPMEKAAR ROAD TURN RIGHT INTO P323 ROAD ALONG P325 ROAD TURN RIGHT INTO SHAKA STREET IN EZAKHENI TAXI RANK ROUTE TWO			
	INDUSTRIAL AR		a ruad along s'	TIMELA ROAD TURN LEFT INTO P333 TURN LEFT INTO EZAKHENI

		<b>transport</b> Department: Transport Province of KwaZulu-Natal		GAZETTE LGKZNG47-2023-FEB REGION: ALL
1)	Application Nun	nber: APP0150811	2)	Gazette Number: LGKZNG47-2023-FEB
3)	Applicant: AJ M. ID NO. 50092807 Association: KL		4)	Applicant Address: PO BOX 9948 LADYSMITH 3370
5)	Existing Licence ID NO. NOT APP	Holder: NOT APPLICABLE	6)	Existing Licence Holder Address: NOT APPLICABLE
7)	Type of applicat	ion: NEW OPERATING LICENCE	8)	Operating Licence Number: NOTAVAILABLE
9)	Vehicle Type: M	INIBUS	10)	1 X 15 (SEATED) + 0 (STANDING)
11)	Region: UTHUK	ELA		
12.1	2202DH2022DH00053442 - EZAKHENI TO LADYSMITH/LYELL STREET TAXI RANK ROUTE ONE A INBOUND: FROM EZAKHENI TAXI RANK AT SHAKA STREET, ALONG SHAKA STREET TURN INTO P325 LOAD AND OFFLOAD, ALONG P325 TURN LEFT INTO HELPMEKAAR ROAD LOAD AND OFFLOAD INTO DANSKRAAL LOAD AND OFFLOAD, ALONG HELPMEKAAR ROAD TURN LEFT INTO NEWCASTLE ROAD, TURN LEFT INTO THOMPSON ROAD INTO ILLING ROAD LOAD AND OFFLOAD ALONG ILLING ROAD TURN RIGHT INTO ALFRED STREET TURN LEFT INTO CRAWSHAW ROAD INTO LYEEL STREET, TURNRIGHT INTO LYELL STREET TAXI RANK.OR PROCEED ALONG ALFRED STREET, TURN LEFT INTO MURCHISON STREET OFFLOAD ALONG MURCHISON TURN LEFT INTO KING STREET TURN LEFT INTO LYELL STREET AND TURN RIGHT INTO LYELL STREET TAXI RANK. B. OUTBOUND: FROM LYELL STREET TAXI RANK TURN LEFT INTO QUEEN STREET, TURN RIGHT INTO LYELL STREET ALONG LYEEL STREET INTO CRASSHSHAW ROAD JONG CRAWSHAW ROAD INTO NEWCASTLE ROAD TURN RIGHT INTO LYELL STREET AND TURN RIGHT INTO CRASSHSHAW ROAD TURD RIGHT INTO P323 ROAD ALONG P325 ROAD TURN RIGHT INTO SHAKA STREET IN RIGHT INTO HELPMEKAAR ROAD ALONG HELPMEKAAR ROAD TURN RIGHT INTO P323 ROAD ALONG P325 ROAD TURN RIGHT INTO SHAKA STREET IN EFT IN RIGHT INTO HELPMEKAAR ROAD ALONG HELPMEKAAR ROAD TURN RIGHT INTO P323 ROAD ALONG P325 ROAD TURN RIGHT INTO SHAKA STREET IN EAKHENI TAXI RANK			
	ROUTE TWO A. INBOUND : FF INDUSTRIAL ARI	OM EZAKHENI D SECTION BUS TERMINUS STIME	LA ROAD ALONG S	TIMELA ROAD TURN LEFT INTO P333 TURN LEFT INTO EZAKHENI

		<b>transport</b> Department: Transport <b>Province of KwaZulu-Natal</b>		GAZETTE LGKZNG47-2023-FEB REGION: ALL
1)	Application Nun	nber: APP0150812	2)	Gazette Number: LGKZNG47-2023-FEB
3)	Applicant: AD M ID NO. 54040610 Association: KL		4)	Applicant Address: P.O BOX 2366 LADYSMITH KWAZULU-NATAL
				3370
5)	Existing Licence ID NO. NOT APP	e Holder: NOT APPLICABLE 'LICABLE	6)	Existing Licence Holder Address: NOT APPLICABLE
7)	Type of applicat	ion: NEW OPERATING LICENCE	8)	Operating Licence Number: NOTAVAILABLE
9)	Vehicle Type: M	INIBUS	10)	1 X 15 (SEATED) + 0 (STANDING)
11)	Region: UTHUK	ELA		
12.1	2202DG2100BF0	0051104 - DRIEFONTEIN TO LADYSMITH		
	ALONG DRIEFO LOAD AND OFFL DRIEFONTEIN R MTATENI, TURN DRIEFONTEIN R OFF LOAD AND TAXI RANK. ALT	NTEIN ROAD, D837, TURN OFF RANJIESVLAKTE, LOA .OAD ALONG DRIEFONTEIN ROAD, TURN LEFT INTO I OAD D837, ALONG DRIEFONTEIN ROAD D837, INTO L OFF, LOAD AND OFF LOAD, ALONG DRIEFONTEIN R OAD, D837, TURN INTO NEWCASTLE ROAD N11, TUR TURN RIGHT INTO ALFRED STREET, TURN LEFT INTO	D AND OFF LOA WATERSHED AN DOORNHOEK, TI OAD, D837 NTSH IN LEFT INTO TH D CRAWSHAW F O MURCHISON	NGOGO THROUGH DRIEFONTEIN ROAD D837, FROM NGOGO D, ALONG DRIEFONTEIN ROAD D837 GUDLINTABN TURN OFF VD BALDASKRAAL, LOAD AND OFF LOAD AND BACK TO JRN OFF LOAD AND OFF LOAD ALONG DRIEFONTEIN ROAD D837 HALINSTHALI, TURN OFF, LOAD AND OFF LOAD, ALONG HOMPSON ROAD, ALONG THOMPSON ROAD INTO ILLING ROAD, HOMPSON ROAD, ALONG THOMPSON ROAD INTO ILLING ROAD, SOAD INTO LYELL STREET AND TURN LEFT INTO LYELL STREET STREET, TURN LEFT INTO KING STREET, TURN LEFT INTO LYELL
	NEWCASTLE RC NEWCASTLE RC OFFLOAD INTO DRIEFONTEIN R DRIEFONTEIN R	)AD, ALTERNATIVELY FROM ILLING ROAD TAXI RANK )AD N11, TURN LEFT INTO DRIEFONTEIN D837 ROAD MTATCNI TURN OFF LOAD AND OFFLOAD, ALONG D OAD TURN RIGHT INTO WATERSHED AND BALDASKI	( TURN RIGHT IN ALONG DRIEFC RIEFONTEIN RC RAAL LOAD ANE FLOAD, DRIEFO	LFRED STREET ALONG ALFRED STREET TURN RIGHT INTO NTO ILLING ROAD INTO THOMPSON ROAD, TURN RIGHT INTO NTEIN ROAD INTO NTSHALINTSHALI TURN OFF AND LOAD AND JAD D837 TO DOORNHOEK TURN OFF LOAD AND OFFLOAD, ALONG O OFFLOAD BACK TO DRIEFONTEIN ROAD, TURN RIGHT INTO RNTEIN ROAD, RANJIESVLAKTE TURN OFF LOAD AND OFFLOAD

		<b>transport</b> Department: Transport Province of KwaZulu-Natal		GAZETTE LGKZNG47-2023-FEB REGION: ALL
1)	Application Nun	nber: APP0150813	2)	Gazette Number: LGKZNG47-2023-FEB
3)	Applicant: T A M ID NO. 74103003 Association: KL		4)	Applicant Address: P O BOX 2238 EZAKHENI 3381
5)	Existing Licence ID NO. NOT APF	e Holder: NOT APPLICABLE PLICABLE	6)	Existing Licence Holder Address: NOT APPLICABLE
7)	Type of applicat	tion: NEW OPERATING LICENCE	8)	Operating Licence Number: NOTAVAILABLE
9)	Vehicle Type: M	INIBUS	10)	1 X 15 (SEATED) + 0 (STANDING)
11)	Region: UTHUK	ELA		
12.1	2202DH2202DH00052785 - ST.CHADS TO LADYSMITH/LYELL STREET TAXI RANK INBOUND: FROM ST CHADS BUS TERMINUS,ALONG ST.CHADS ROAD TURN LEFT INTO HELPMEKAAR ROAD TO DANSKRAAL LOAD AND OFFLOAD ALONG HELPMEKAAR ROAD TURN LEFT INTO NEWCASTLE ROAD ALONG NEWCASTLE ROAD TURN LEFT INTO THOMPSON ROAD,ALONG THOMPSON ROAD INTO ILLING ROAD LOAD AND OFFLOAD,ALONG ILLING ROAD TURN RIGHT INTO ALFRED STREET ALONG ALFRED STREET TURN LEFT INTO CRAWSHAW ROAD INTO LYELL STREET ALONG LYELL STREET TURN LEFT INTO LYELL STREET TAXI RANK. OUTBOUND: FROM LYELL STREET TAXI RANK,TURN LEFT INTO QUEEN STREET ALONG QUEEN STREET TURN RIGHT INTO LYELL STREET,ALONG LYELL STREET INTO CRAWSHAW ROAD INTO NEWCASTLE ROAD,ALONG NEWCASTLE ROAD TURN RIGHT INTO HELPMEKAAR ROAD ALONG HELPMEKAAR ROAD TURN RIGHT INTO ST.CHADS ROAD OFFLOAD AND LOAD INTO ST.CHADS BUS TERMINUS.			

		<b>transport</b> Department: Transport Province of KwaZulu-Natal		GAZETTE LGKZNG47-2023-FEB REGION: ALL
1)	Application Nur	nber: APP0150814	2)	Gazette Number: LGKZNG47-2023-FEB
3)	Applicant: SA M ID NO. 50111850 Association: KL		4)	Applicant Address: PO BOX 3257 LADYSMITH 3370
5)	Existing Licenc ID NO. NOT APP	e Holder: NOT APPLICABLE PLICABLE	6)	Existing Licence Holder Address: NOT APPLICABLE
7)	Type of applica	tion: NEW OPERATING LICENCE	8)	Operating Licence Number: NOTAVAILABLE
9)	Vehicle Type: N	IINIBUS	10)	1 X 15 (SEATED) + 0 (STANDING)
11)	Region: UTHUK	ELA		
12.1	2202DI2202DH0	0051075 - STEADVILLE TO LADYSMITH / LYELL STRE	ET TAXI RANK	
	INBOUND.			
		LLE TAXI RANK AT MADIBA STREET, JOIN CEMETRY T, TURN LEFT TO CRAWSHAW ROAD, JOIN LYELL S		FT TO ILIING ROAD, OFF AND LOAD PASSENGERS, TURN RIGHT TO FT TO LYELL STREET TAXI RANK.
	OUTBOUND.			
				LYELL STREET, JOIN CRAWSHAW ROAD, TURN RIGHT TO ALFRED IGHT TO CEMETERY ROAD, JOIN MADIBA ROAD AT STEADVILLE
12.2	2202DI2202DH0	0051076 - STEADVILLE TO PIETERS INDUSTRIAL ARE	EA.	
	FROM STEADVILLE TAXI RANK, JOIN MADIBA ROAD, TURN LEFT TO TSAKANE ROAD, TURN RIGHT TO PIETERS ROAD, AND PROCEED TO PIETERS INDUSTRIAL AREA, RETURN USING THE SAME ROUTE			

		<b>transport</b> Department: Transport Province of KwaZulu-Natal		GAZETTE LGKZNG47-2023-FEB REGION: ALL
1)	Application Nun	nber: APP0150815	2)	Gazette Number: LGKZNG47-2023-FEB
3)	Applicant: SI DL ID NO. 71050555 Association: KL		4)	Applicant Address: P.O BOX2371 LADYSMITH 3370
5)	Existing Licence ID NO. NOT APP	e Holder: NOT APPLICABLE PLICABLE	6)	Existing Licence Holder Address: NOT APPLICABLE
7)	Type of applicat	ion: NEW OPERATING LICENCE	8)	Operating Licence Number: NOTAVAILABLE
9)	Vehicle Type: M	INIBUS	10)	1 X 15 (SEATED) + 0 (STANDING)
11)	Region: UTHUK	ELA		
	INBOUND. FROM APPROVED TAXI RANK AT SECTION E SUPERMARKET, CHIEF LUTHULI STREET TURN RIGHT INTO MOSES MABIDA STREET, TURN LEFT INTO P333 ROAD, TURN RIGHT INTO PIETERS ROAD, TURN LEFT TO HELPMEKAAR ROAD, DANSKRAAL LOAD AND OFFLOAD, PROCEED TO HELPMEKAAR ROAD, TURN LEFT INTO NEWCASTLE ROAD AND TURN LEFT INTO THOMPSON ROAD, ILLING ROAD LOAD AND OFFLOAD, TURN RIGHT INTO ALFRED STREET, TURN LEFT INTO CRAWSHAW ROAD INTO LYELL STREET TURN LEFT INTO LYELL STREET, ALTERNATIVELY, PROCEED ALONG ALFRED STREET TURN LEFT INTO MURCHISON STREET OFF LOAD ALONG MURCHISON AND TURN LEFT INTO KING STEED AND LEFT INTO LYELL STREET AN TURN RIGHT INTO LYELL STREET TAXI RANK. OUTBOUND. FROM ILLING ROAD TAXI RANK, TURN RIGHT INTO ALFRED STREET, TURN RIGHT INTO NEWCASTLE ROAD N11, TURN LEFT INTO DRIEFONTEIN ROA TURN LEFT INTO D287 ROAD ALONG D287 OFFLOAD AND LOAD, TURN LEFT OR RIGHT INTO ESIDAKENI BURFORD TAXI RANK.			
12.2		DFFLOAD AT APPROVED AREAS ONLY. 0051107 - EZAKHENI E SECTION TO PIETERS INDUSTRI		
12.2	INBOUND. FROM SECTION E SUPERMARKET, CHIEF LUTHULI STREET TURN LEFT INTO MOSES MABIDA STREET ALONG MOSES MABIDA STREET, ALONG MOSES MADIBA, TURN RIGHT INTO RHOLIHLANHLA ROAD, ALONG RHOLIHLANHLA INTO PIETERS INDUSTRIAL AREA. OR			
		E SUPERMARKET, CHIEF ALBERT LUTHULI STREET, TU D P333 ROAD, ALONG P333 ROAD, INTO PIETERS INDUS		ITO MOSES MADIBA STREET, ALONG MOSES MADIBA STREET,

	<b>transport</b> Department:         Transport         Province of KwaZulu-Natal		GAZETTE LGKZNG47-2023-FEB REGION: ALL	
1)	Application Number: APP0150828	2)	Gazette Number: LGKZNG47-2023-FEB	
3)	Applicant: □ OLWETHONGO PROJECTS (PTY) LTD ID NO. 2018/340502//07 Association: NOT AVAILABLE	4)	Applicant Address: 103 FUNDA ROAD ST WENDOLINS RIDGE 3609	
5)	Existing Licence Holder: NOT APPLICABLE ID NO. NOT APPLICABLE	6)	Existing Licence Holder Address: NOT APPLICABLE	
7)	Type of application: NEW OPERATING LICENCE	8)	Operating Licence Number: NOTAVAILABLE	
9)	Vehicle Type: MINIBUS	10)	1 X 15 (SEATED) + 0 (STANDING)	
11)	Region: ETHEKWENI AND ILEMBE			
12.1	KZPRERC2902919 - STAFF AND THEIR PERSONAL EFFECTS: MOODIES STREET, PINETOWN TO STEELBANK KZN FROM MOODIES STREET, PINETOWN NEAR AS CASH AND CARRY LEFT INTO CHAPEL STREET, RIGHT INTO CROMPTON STREET, RIGHT INTO FORREST ROAD AND PROCEED ALONG TROTTER ROAD, PICK UP AT STEELBANK KZN AND RETURN. RETURN FROM STEELBANK AT 19 - 21 TROTTER ROAD AND PROCEED ALONG FORREST ROAD LEFT INTO CROMPTON STREET, LEFT INTO RAILWAY STREET AND PROCEED ALONG MOODIES STREET AND DROP OFF AND PICK UP NEAR AS CASH AND CARRY. ALTERNATIVE FROM MOODIES STREET NEAR AS CASH AND CARRY, RIGHT INTO DALES AVENUE, RIGHT INTO CROMPTON STREET, RIGHT INTO FORREST ROAD, LEFT INTO MARIANHILL ROAD, RIGHT INTO FINE LANE AND PROCEED ALONG TROTTER ROAD TO DROP AND PICK UP AT STEELBANK KZN AND RETURN. RETURN			

HE LUHN FROM STEELBANK KZN AT 19 - 21 TROTTER ROAD I PROCEED ALONG FINE LANE. I TURN LEFT INTO MARIANNHILL ROAD, RIGHT INTO FORREST ROAD, LEFT INTO CROMPTON STREET, LEFT INTO HILL STREET, RIGHT INTO MOODIES STREET TO DROP AT A5 CASH AND CARRY.

		<b>transport</b> Department: Transport Province of KwaZulu-Natal		GAZETTE LGKZNG47-2023-FEB REGION: ALL
1)	Application Nun	nber: APP0150832	2)	Gazette Number: LGKZNG47-2023-FEB
3)	Applicant: KA M ID NO. 50091006 Association: KL		4)	Applicant Address: PO BOX 2372 LADYSMITH 3370
5)	Existing Licence ID NO. NOT APF	e Holder: NOT APPLICABLE PLICABLE	6)	Existing Licence Holder Address: NOT APPLICABLE
7)	Type of applicat	ion: NEW OPERATING LICENCE	8)	Operating Licence Number: NOTAVAILABLE
9)	Vehicle Type: M	INIBUS	10)	1 X 15 (SEATED) + 0 (STANDING)
11)	Region: UTHUK	ELA		
12.1	2202DH2202DH00052785 - ST.CHADS TO LADYSMITH/LYELL STREET TAXI RANK INBOUND: FROM ST CHADS BUS TERMINUS, ALONG ST.CHADS ROAD TURN LEFT INTO HELPMEKAAR ROAD TO DANSKRAAL LOAD AND OFFLOAD ALONG HELPMEKAAR ROAD TURN LEFT INTO NEWCASTLE ROAD ALONG NEWCASTLE ROAD TURN LEFT INTO THOMPSON ROAD, ALONG THOMPSON ROAD INTO ILLING ROAD LOAD AND OFFLOAD, ALONG ILLING ROAD TURN RIGHT INTO ALFRED STREET ALONG ALFRED STREET TURN LEFT INTO CRAWSHAW ROAD INTO LYELL STREET ALONG LYELL STREET TURN LEFT INTO LYELL STREET TAXI RANK. OUTBOUND: FROM LYELL STREET TAXI RANK, TURN LEFT INTO QUEEN STREET ALONG QUEEN STREET TURN RIGHT INTO LYELL STREET, ALONG LYELL STREET INTO CRAWSHAW ROAD INTO NEWCASTLE ROAD, ALONG NEWCASTLE ROAD TURN RIGHT INTO LYELL STREET, ALONG LYELL STREET INTO CRAWSHAW ROAD INTO NEWCASTLE ROAD, ALONG NEWCASTLE ROAD TURN RIGHT INTO LEPPMEKAAR ROAD ALONG HELPMEKAAR ROAD TURN RIGHT INTO ST.CHADS ROAD OFFLOAD AND LOAD INTO ST.CHADS BUS TERMINUS.			

		transport		GAZETTE
		Transport		LGKZNG47-2023-FEB
	Allowing Bull	Province of KwaZulu-Natal		REGION: ALL
1)	Application Num	nber: APP0150855	2)	Gazette Number: LGKZNG47-2023-FEB
3)	Applicant: MN F ID NO. 69042555 Association: PC		4)	Applicant Address: PO BOX 2011 POMEROY KWA ZULU NATAL 3020
5)	Existing Licence ID NO. NOT APP	e Holder: NOT APPLICABLE PLICABLE	6)	Existing Licence Holder Address: NOT APPLICABLE
7)	Type of applicat	ion: NEW OPERATING LICENCE	8)	Operating Licence Number: NOTAVAILABLE
9)	Vehicle Type: M		10)	1 X 15 (SEATED) + 0 (STANDING)
11)	Region: UMZIN			
12.1	ALTERNATIVE 1 TO WILSON STF LANDMAN STRE HATTINGSPRUI' FROM NEWCAS R103 TO VILLER M2, FROM M2 O ANDERSON STF COMMISSIONEF	IEET, DUNDEE, FROM WILSON ST TURN LEFT INTO V ET (R68), FROM KARL LANDMAN STREET FOLLOW R FOLLOW R621 TO DANNHAUSER, FROM DANNHAUS TLE TURN LEFT ONTO R34 (MEMEL), FOLLOW R34 TC S, FROM VILLERS TURN RIGHT ONTO N3, FOLLOW N FF- RAMP ONTO SIEMERT ROAD (M31), FROM SIMER IEET, FROM ANDERSON STREET TO NUGGET STREE I STREET TURN RIGHT INTO RISSIK STREET (M9), FR	) TURN RIGHT IN ICTORIA STREE 168, FROM R68 T SER FOLLOW R6 0 MEMEL, FOLLOW 13 TO HEIDELBU T ROAD (M31) FC T, FROM NUGGE OM RISSIK STRE	INT IO JOHANNESBORG. ITO R33 POMEROY FOLLOW R33 TO HELPMEKAAR, FOLLOW R33 T (R68), FROM VICTORIA STREET TURN RIGHT INTO KARL URN RIGHT INTO R621, FOLLOW R621 TO HATTINGSPRUIT, FROM 21 TO N11 TURN RIGHT ONTO N11 FOLLOW N11 TO NEWCASTLE, W R34 TO VREDE, FOLLOW R34 TO COMELIA (R103), FOLLOW RG, FOLLOW N3 TO JOHANNESBURG, FROM N3 TURN LEFT ONTO DULOW INTO END STREET, FROM END STREET OFF RAMP ONTO ET STREET TURN LEFT INTO COMMISSIONER STREET (R24), FROM EET (M9) TURN RIGHT INTO DEVILLERS STREET, FROM DEVILLERS D STREET JOHANNESBURG RAILWAY STATION TAXI RANK.
	ALTERNATIVE 2 TO WILSON STF LANDMAN STRE HATTINGSPRUI' BYPASS, FROM STREET, FROM TO STANDERTO STREET, FROM, HEILDELBURG,	EET, DUNDEE, FROM WILSON STREET TURN LEFT IN ET (R68), FROM KARL LANDMAN STREET FOLLOW R F FOLLOW R621 TO DANNHAUSER, FROM DANNHAUS NEWCASTLE BYPASS FOLLOW N11 TO VOLKSRUS (L JOUBERT STREET TURN RIGHT INTO DAN PIENAAR S DN (BOTHA STREET, FROM BOTHA STREET TURN LE KROG STREET EXIT STANDERTON ON R23 FOLLOW I	ITO VICTORIA S 68, FROM R68 TU 5ER FOLLOW R6 AINGSNEK STRE 5TREET (R543), F FT INTO LOMBA R23 PAS GREYLI BURG, FOLLOW	TO R33 POMEROY, FOLLOW R33 TO HELPMEKAAR, FOLLOW R33 TREET (R68), FROM VICTORIA STREET TURN RIGHT INTO KARL JRN RIGHT INTO R621 FOLLOW R621 TO HATTINGSPRUIT, FROM 21 TO N11, TURN RIGHT N11, FOLLOW N11TO NEWCASTLE EET), FROM LAINGSNEK STREET TURN LEFT INTO JOUBERT FROM DAN PIENAAR STREET TURN RIGHT ONTO R23 FOLLOW R23 ARD STREET, FROM LOMBAARD STREET TURN LEFT INTO KROG INGSTAD, FOLLOW R23 PASS BALFOUR, FOLLOW R23 TO N3 TO JOHANNESBURG, FROM N3 TURN LEFT ONTO M2, FROM M2 END STREET
12.2	2001BC2001BC0	0053078 - POMEROY TO TUGELA FERRY.		
12.3		Y TAXI (SHEPSTONE STREET) TURN LEFT ONTO R33 0053084 - POMEROY TO DUNDEE	FOLLOW R33 TO	D TUGELA FERRY TAXI RANK OFF- LOAD & LOAD AND RETURN
12.5	FROM POMERO DUNDEE, FROM	Y TAXI RANK (SHEPSTONE STREET) TURN LEFT ONT	O R33 FOLLOW STREET (R68), F	R33 TO HELPMEKAAR, FOLLOW R33 TO WILSON STREET, ROM VICTORIA STREET (R68) TURN LEFT INTO TAXI RANK OFF
12.4	LOAD AND LOAD		O MACHIJANE R	LEFT INTO R33, TURN RIGHT P363(EMZWENI) PASS EMSITHA OFF OAD OFF LOAD AND LOAD, MKHAMU OFF LOAD AND LOAD, TURN
12.5	PASS MOZANE	IS115153 - FROM POMEROY TAXI RANK TURN RIGHT DFF LOAD AND LOAD, KWAMAYITHANQAZE OFF LOAI .OAD AND LOAD, STRAIGHT TO ELENGE OFF LOAD A	D AND LOAD, FO	OW R33 PASS BHOVINI TURN LEFT TO P32 OFF LOAD AND LOAD, ILLOW HELPMEKAAR ROAD (P32) AND TURN LEFT P361 PASS IETURN BACK USING THE SAME ROUTE.
12.6	FROM POMERO	IS115184 - POMEROY TO EMTHALENI Y TAXI RANK TURN LEFT INTO R33, FOLLOW R33 ANE S OFF LOAD AND LOAD, PASS EMTHALENI OFF LOAD		287, PASS GORDIN OFF LOAD AND LOAD, GO STRAIGHT WITH RETURN USING THE SAME ROUTE.
12.7	PICK AND DROF KWAMNYOVU P	, FOLLOW P281 PASS KWASHANGASE PICK AND DRO	DP, FOLLOW P28	W R33, TURN RIGHT INTO P281, FOLLOW P281 PASS ESTHUBINI 31 PASS GUNJANE OFF LOAD AND LOAD, FOLLOW P281 PASS A OFF LOAD AND LOAD UP TO EMANGWENI, ESDIBE PICK AND
12.8	FROM POMERO LOAD, FOLLOW			R33 THEN TURN RIGHT INTO P281 PASS ESTHUBINI OFFLOAD AND MNYOVU OFFLOAD AND LOAD, PASS EMZWENI PICK AND DROP
12.9	PASS GWAMAN D1273 FOLLOW	DA PICK AND DROP, PASS MAKHANKANÈ PICK AND D D1273 PASS EMBONGOLWENI PICK AND DROP, PASS	OROP, PASS MQ/ SESKHALENI PIC	LEFT INTO R33 FOLLOW R33 TO ROAD FOUR PICK AND DROP, AWENI PICK AND DROP, PASS CHWAKA THEN TURN LEFT INTO SK AND DROP PASS ESDAKENI PICK AND DROP, PASS ID DROP AND RETURN BACK USING THE SAME ROUTE.
12.10	GWAMANDA PIC	XK AND DROP, PASS MAKHANKANE PICK AND DROP, PASS EMBONGOLWENI PICK AND DROP, PASS ESKH	PASS MOAWENI	LEFT INTO R33 FOLLOW R33 UP TO ROAD FOUR PICK AND DROP PICK AND DROP, PASS CHWAKA THEN TURN LEFT INTO D1273 RN RIGHT TO KWAGXOBANYAWO PICK AND DROP AND RETURN
12.11	FROM POMERO GWAMANDA PIC EMAHLABA PICH	CK AND DROP PASS MAKHANKANE THEN TURN LEFT ( AND DROP AND RETURN BACK USING THE SAME R	P365 PASS NTIL	133 TO ROUD FOUR PICK AND DROP TURN LEFT INTO P365 I PICK AND DROP PASS EHAWINI, EMNGENI, EMAZABELA,
12.12	FROM POMERO AND DROP, PAS PASS EMBONGO	S MAKHANKANE PICK AND DROP, PASS MQAWENI P	ICK AND DROP, D1273 THEN TUI	IS TO ROAD FOUR PICK AND DROP, FOLLOW GWAMANDA PICK PASS CHWAKA THEN TURN LEFT INTO D1273 FOLLOW D1273 RN RIGHT KWADUMA PICK AND DROP PASS OSIZWENI PICK AND IN BACK USING THE SAME ROUTE.





12.13 KZPRERC2802469 - POMEROY TO GREYTOWN FROM GREYTOWN TAXI RANK (SHEPSTONE STREET) TURN LEFT INTO R33 FOLLOW R33 PASS TUGELA FERRY PASS KOPI, PASS KEATES DRIFT, PASS NGOME AND DROP OFF, FOLLOW R33 THEN TURN RIGHT INTO R74, FOLLOW R74 AND TURN LEFT INTO BELL STREET AND TURN LEFT INTO SARGEANT STREET UP TO GREYTOWN TAXI RANK DROP OFF AND PICK UP AND RETURN USING THE SAME ROUTE.

×		transport		0 A 7FTTF	
2		transport Department:		GAZETTE	
2		Transport		LGKZNG47-2023-FEB	
	AND AND AND	Province of KwaZulu-Natal		REGION: ALL	
1)	Application Nun	nber: APP0150860	2)	Gazette Number: LGKZNG47-2023-FEB	
3)	Applicant: PP D ID NO. 78010452 Association: GA		4)	Applicant Address: P O BOX 1663 MANABA BEACH	
5)	Existing Licence ID NO. NOT APF	Holder: NOT APPLICABLE LICABLE	6)	4276 Existing Licence Holder Address: NOT APPLICABLE	
7) 9)	Vehicle Type: M		8) 10)	<b>Operating Licence Number:</b> NOTAVAILABLE 1 X 15 (SEATED) + 0 (STANDING)	
11)	Region: UGU-O	GWINI 1055114 - GAMALAKHE TO PORT SHEPSTONE VIA SHEL			
12.1	FROM GAMALA PROCEED TO R SHEPSTONE ST LEFT ONTO MBA ROAD,TURN RIG	THE TOWNSHIP, OUR TAXIS PROCEED STRAIGHT TO S 20, TURN RIGHT ONTO R012, TURN LEFT ONTO BAZLE REET AND BACK, TURN LEFT ONTO RYDER STREET, TI NGO VALLEY AND BACK, TURN LEFT ONTO ALBERVILL HT ONTO N2 AND BACK TO R102, TURN LEFT ONTO M/ AIGHT TO AIKEN STREET, TURN RIGHT ONTO R102/ N2	T MICHAELS ( EY STREET, T URN LEFT ON LE ROAD, TUF AIN HARDING	USING KNOX GORE ROAD, TURN LEFT ONTO MARINE DRIVE, URN RIGHT ONTO REYNOLD STREET, TURN LEFT ONTO DENNIS ITO BAZLEY STREET, TURN LEFT ONTO REYNOLD STREET, TURN RN LEFT ONTO UMZIMKHULU SUGAR MILL ROAD /OLD DURBAN THROUGH ESCOMBE STREET, TURN RIGHT ONTO REYNOLD ONTO R620 BACK TO GAMALAKHE USING THE ROUTE MENTIONED	
	FROM GAMALA PASSENGERS IN DRIVE IN NASH SHEPSTONE PR SCHOOL, PORT SHEPSTONE PR	KHE TOWNSHIP, INKULU, EMQOLOMBENI, QINABOUT, E I THE FOLLOWING AREA:- ST MICHAELS, SURF BAY, M SERVICE STATION, ESAVIDI TECHNICAL COLLEGE, ZEE OVINCIAL HOSPITAL, PORT SHEPSTONE POST OFFICE SHEPSTONE JUNIOR PRIMARY, PORT SHEPSTONE SEI IMARY, PORT SHEPSTONE SECONDARY SCHOOL, JAI I	YOLA, BEAXH BRA-MBANGO SHOPRITE C NIOR PRIMAF HINDU PRIMA	KWAXABA AND THEMBELIHLE PICKING AND DROPPING OFF TERMINUS, DAWN VIEW, OLD MAC DONALD, SHELLY BEACH, VALLEY, OGWINI REGIONAL OFFICE,PICKS PAY, PORT HECKERS, O.K. FURNITURE STORE, PORT SHEPSTONE HIGH IY, SUID-NATAL HOERSKOOL, SUID-NATAL PRIMERE SKOOL, PORT RY, R.A. ENGAR PRIMARY, MARBURG PRIMARY, MERLEWOOD ARY AND MERLEWOOD PRE-PRIMARY SCHOOL. DECISION:	
12.2	2206EX22067A0	0056412 - GAMALAKHE TO PORT SHEPSTONE ROUTE D	ESCRIPTION	:	
	FROM GAMALAKHE TOWNSHIP, TURN LEFT ONTO IZOTSHA/ OLD MAIN BUSHVALE ROAD, TURN RIGHT ONTO R102, TURN LEFT ONTO MAIN HARDING ROAD TO ESCOMBE STREET, TURN RIGHT ONTO AIKEN STREET, TURN LEFT ONTO REYNOLD STREET, TURN LEFT ONTO BAZLEY STREET, TURN RIGHT ONTO N2/R102, TURN LEFT ONTO R620, TURN LEFT ONTO MARINE DRIVE, TURN LEFT TO MARGATE TOWN, TURN LEFT ONTO BAZLEY STREET, TURN RIGHT ONTO N2/R102, TURN LEFT ONTO R620, TURN LEFT ONTO MARINE DRIVE, TURN LEFT TO MARGATE TOWN, TURN RIGHT ONTO ERASMUS ROAD, PROCEED ONTO WARTSKI DRIVE, PROCEED TO ROOSEVELDT ROAD, TURN LEFT TO TOTO DEDER ROAD AND BACK, TURN LEFT ONTO BOBY LOCK ROAD, TURN ONTO LOUIS BOTH AVENUE, TURN LEFT ONTO LINKS ROAD, PROCEED TO BOBBY LOCK ROAD, AND TURN RIGHT ONTO BUSHVALE ROAD OR FROM BOBBY LOCK ROAD TURN RIGHT TO TO LINKS ROAD, TURN LEFT TO TEDDER ROAD, AND TURN RIGHT ONTO BUSHVALE ROAD TO RAMALAKHE OR BACK TO PORT SHEPSTONE. STOPPING POINTS: PICK UP AND DROP OF PASSENGERS FROM THE FOLLOWING AREAS: GAMALAKHE TOWNSHIP, INKULU, QINABOUT, ESIGEDLENI, KWAXABA, EMOOLOMBENI, MARBURG, PORT SHEPSTONE TOWN, ZEBRA / MBANGO VALLEY, OGWINI REGIONAL OFFICE, NASH SERVICE STATION, PORT SHEPSTONE / ESAVIDI TECHNICAL COLLEGE, PORT SHEPSTONE HOSPITAL, PICK 'N PAY, PORT SHEPSTONE POST OFFICE, O.K. FURNITURE, SHOPRITE CHECKERS, OLD MAC DONALD, DAWN VIEW, BEACH TERMINUS, MYOLA, SUPF BAY, ST MICHAEL'S SHELLY BEACH, ESKOM, IVUNGU, IKOMITI EZINYONINI, MANBA FEDERATED TIMBERS, BP GARAGE, ENGINE GARAGE, SPAR SUPERMARKET, MANABA, ENKONGWENI, MARGATE ONY, CHECKERS, SCHOOL, MARGATE POVINCIAL OPERMENT, MARGATE PRE-PRIMARY, MARGATE POLICE STATION, PICK 'N PAY, VILLAGE OF HAPPINESS, MARGATE SPORTS SCHOOL, MARGATE PROVINCIAL HOSPITAL, MARGATE EPRE-PRIMARY, MARGATE PROVINCIAL ANDELA, MARGATE EPRE-PRIMARY, MARGATE PROVINCIAL HOSPITAL, MARGATE EPRE-PRIMARY, MARGATE PROVINCIAL HOSPITAL, MARGATE EPRE-PRIMARY, MARGATE PROVINCIAL ANDELA, MARGATE ENTONN SUPERMARKA, MARGATE PROVINCIAL HOSPITAL, MARGATE EPRE-PRIMARY, MARGATE PROVINCIAL ANDELA, MARGATE EPRE-PRIMARY, MARGATE PROVINCIAL HOSPITAL,				
12.3		0056413 - GAMALAKHE TO PORT SHEPSTONE VIA IZOTS			
12.4	FROM GAMALAKHE TOWNSHIP PROCEED TO LAMALIA, TURN LEFT ONTO IZOTSHA/ BUSHVALE ROAD, PROCEED TO MARBURG, TURN LEFT ONTO HARDING ROAD/ N2 AND BACK, TURN LEFT ONTO UNZIMKHULU SUGAR MILL ROAD, TURN RIGHT ONTO ALBERSVILLE ROAD, TURN RIGHT ONTO ALBERSVILLE ROAD, TURN RIGHT ONTO ALBERSVILLE ROAD, TURN RIGHT ONTO ALBERSVILLE ROAD, TURN RIGHT ONTO ALBERSVILLE ROAD, TURN RIGHT ONTO ALBERSVILLE ROAD, TURN RIGHT ONTO ALBERSVILLE ROAD, TURN RIGHT ONTO ALBERSVILLE ROAD, TURN RIGHT ONTO ALBERSVILLE ROAD, TURN RIGHT ONTO ALBERSVILLE ROAD, TURN RIGHT ONTO ALBERSVILLE ROAD, TURN RIGHT ONTO REYNOLD STREET, TURN RIGHT ONTO BAZLEY STREET, TURN RIGHT ONTO REYNOLD STREET, TURN RIGHT ONTO BAZLEY STREET, TURN LEFT ONTO BAZLEY STREET, TURN LEFT ONTO RIOL TORIO, TURN LEFT ONTO RIOL REYNOLD STREET AND BACK TO GAMALAKHE. STOPPING POINTS: GAMALAKHE - MARGATE TAXI OWNERS ASSOCIATION'S TAXIS TRANSPORT PASSENGERS FROM GAMALAKHE TOWNSHIP, IMKULU, QINABOUT, ESIGEDLENI, EMQOLOMBENIAND THEMBALIHLE FULL OF PASSENGERS PICKING AND DROPPING OF PASSENGERS IN THE FOLLOWING AREA.' IZOTSHA', EMNQAMULEZWENI, SKOGHEIM, MARBURG BATES AND PORT SHEPSTONE TOWN, PICK AND DROP OFF LEARNERS AT MARBURG SECONDARY, MELERWOOD SECONDARY, MERLEYWOOD PRIMARY, MERLEWOOD PRE-PRIMARY. MARBURG PRIMARY, R.A ENGAR PRIMARY, PORT SHEPSTONE PRIMARY, JAI HINDU PRIMARY, PORT SHEPSTONE SECONDARY, PORT SHEPSTONE JUNIOR AND SENIOR PRIMARY, SUID-NATAL HOERSKOL. PORT SHEPSTONE PROVINCIAL HOSPITAL, PORT SHEPSTONE HIGH SCHOOL, PICK 'N PAY, PORT SHEPSTONE POST OFFICE, O.K. FURNITURE, SHOPRITE CHECKERS AND BACK TO GAMALAKHE TOWNSHIP.				
12.4		0056418 - GAMALAKHE VIA MARGATE TO PORT SHEPST			
	MARGATE USIN ALEXANDER RO ROAD, PROCEE LEFT ONTO BAZ STREET, AND BA STREET, TURN I ROAD, TURN RI THE SAME ROU PASSENGERS F CHECKERS, MAI MARGATE AIRPO EZINYOWINI, KC SERVICE STATIC N'PAY, PORT SH SENIOR PRIMAF JAIHINDU, MARE	3 MARINE DRIVE, TURN RIGHT ONTO ERAMUS ROAD, F AD, TURN RIGHT ONTO TEDDER STREET, PROCEED TO D TO ROSEVELDT STREET, WARSTKI DRIVE, TURN LE LEY STREET, TURN RIGHT ONTO CONNER STREET, TU CK TO RYDER STREET, TURN RIGHT ONTO ESCOMBE EFT ONTO MBANUO VALLEY ROAD AND BACK, TURN L SHT ONTO N2 AND BACK. TURN LEFT ONTO MAIN HARF ROM THE FOLLOWING AREAS: CHECKERS, PRIDE AND RGATE SPORTS SCHOOL, MARGATE PRE - PRIMARY, V DRT, EZIMSIMBINI, /LUSTRE PLATINU, KWAMALANDELA MITI, ST MICHAEL'S, SURF BAY, ESKOM, SHELLY BEAC DN, PORT SHEPSTONE/ESYIDI TECHNICAL COLLEGE, D EPSTONE HIGH SCHOOL, PORT SHEPSTONE PROVINC	PROCEED TO J LOUIS BOTI JET ONTO R6: JRN LEFT ONTO R6: STREET, TUL JEFT ONTO A JDING ROAD, F VILLAGE OF H. , KWAGXAGX H, MYOLA, BL JUWINI REGIC JAL HOSPITA OR PRIMARY D PRE/PRIMA	EACH TERMINUS, DRIVE INN, DAWN VIEWOLD MAC DONALD, NASH DNAL OFFICE, OSLO BEACH, /ZEBRA/ UMBAUGO VALLEY, PICK L, PORT SHEPSTONE JUNIOR PRIMARY, PORT SHEPSTONE , PORT SHEPSTONE PRIMARY, PORT SHEPSTONE SECONDARY, RY, MERLEWOOD SECONDARY, MARBURG SECONDARY, AND	

<b>1</b>	1000			
		transport		GAZETTE
- Ch		Department:		LGKZNG47-2023-FEB
	Annual Annual	Transport Province of KwaZulu-Natal		REGION: ALL
12.5	2206EX2206EZ0	0055111 - GAMALAKHE TO MARGATE.		
	FROM GAMALAH TURN LEFT ONT PASS SEASLOP MARINE DRIVE, SHEPSTONE ST ONTO MBANGO	KHE TAXI RANK, TURN RIGHT INTO BUS TO LOUIS BOTHA AVENUE, TURN RIGHT ES, PROCEED TO WARTSKI DRIVE, THF TURN RIGHT ONTO R102, TURN LEFT C REET AND BACK, TURN LEFT ONTO RY VALLEY ROAD AND BACK TO ALBERSY	HVALE ROAD, TURN LEFT INTO BOBBY LOCK, TU INTO BOBBY LOCK, TURN, RIGHT ONTO LINKS R IOUGH ERASMUS ROAD, TURN RIGHT ONTO MAP INTO BAZLEY STREET, TURN LEFT ONTO REYNO DER STREET, TURN RIGHT ONTO ESCOMBE STR ILLE ROAD, TURN LEFT ONTO UMZIMKHULU SUG HARDING ROAD OR PROCEED TO R102 AND BAC	OAD, TURN RIGHT ONTO ROOSEVELDT ROAD, NINE DRIVE, PROCEED TO R620 THROUGH TO LD STREET, TURN LEFT ONTO DENNIS EET, TURN LEFT ONTO REYNOLD, TURN LEFT AR MILL ROAD PROCEED TO MARBURG, TURN
	STOPPING POIN	ITS.		
	UP AND DROPP HOSPITAL MARG STATION, VILLA EZINYONINI, IVL SERVICE STATIO PAY, PORT SHE SHEPSTONE HI SHEPSTONE PF	ING OFF PASSENGERS IN THE FOLLOW GATE SPORT SCHOOL, MARGATE PRE- IGE OF HAPPINESS, CHECKERS, PICK N JNGU, IKOMITI ST MICHAEL'S SURF BAY ON, PORT SHEPSTONE / ESAVIDI TECHI PSTONE PROVINCIAL HOSPITAL, PORT GH SCHOOL, PORT SHEPSTONE JUNIOI IIMARY SCHOOL, PORT SHEPSTONE SE OL, R.A ENGAR PRIMARY SCHOOL, ME	SIGEDLENI, EMOOLOMBENI, ESIKHALENI, THEME VING AREA: MARGATE EXTENSION 3&7, EZINSIM PRIMARY SCHOOL, MARGATE PRIMARY SCHOOL PAY, SHOPRITE CHECKERS, KWAMALANDELA, K , SHELLY BEACH, MYOLA BEACH TERMINUS, OLL NICAL COLLEGE, OGWINI REGIONAL OFFICE, OSI SHEPSTONE POST OFFICE, SHOPRITE CHECKEF P RIMARY SCHOOL, PORT SHEPSTONE SENIOR CONDARY SCHOOL, JAIHINDU PRIMARY SCHOLL RLEWOOD SECONDARY SCHOOL, MERLEWOOD I	I/ LUSTRE PLATING, MARGATE PRIVATE , SOUTH COAST ACADEMY, MARGATE POLICE WAGXAGXA, ENKONGWENI, MANABA, D MAC DONALD, DRIVE-IN, DAWN VIEW, NASH LO BEACH, ZEBRA/MBANGO VALLEY, PICK 'N RS IN PORT SHEPSTONE TOWN, PORT PRIMARY, SUID-NATAL HOERSKOOL, PORT , MARBURG SECONDARY SCHOOL, MARBURG
12.6	2206EX2206EZ0	0056417 - GAMALAKHE VIA MARGATE V	IA IVUNGU/ST MICHAEL/SHELLY BEACH/IZOTSHA	ROUTE DESCRIPTION:
	ESKOM, SHELLY TO WARSTKI DF LOCK AND BACI ASSOCIATION'S QIMAABOUT, ES HAPPINESS, MA	Y BEACH AND BACK STILL USING MARIN RIVE ONTO ROOSEVELDT STREET PICK X, USING THE SAME ROUTE AS MENTIO TAXIS PICK UP AND DROP OFF PASSE IGEDLENI, KWAXABA, ST MICHAELS, SI RGATE PRIVATE HOSPITAL, MARGATE NI, LUSTRE PLATING OR VIA ZOTSHA US	DNTO LAMALIA STRAIGHT TO ST MICHAEL'S, TUR IE DRIVE, TURN LEFT INTO MARGATE TOWN, TUI ING UP AND DROPPING OF PASSENGERS, PROC NED - ABOVE BACK TO GAMALAKHE TOWNSHIP, NGERS FROM GAMALAKHE TOWNSHIP, INKULU, FELLY BEACH, IVUNGU EZINYONINI, MANABA, EN SPORT SCHOOL, MARGATE PRE-PRIMARY, MARG SING BUSHYVALE ROAD ZOTSHA, TURN RIGHT O	RN RIGHT ONTO ERASMUS ROAD, PROCEED EED ONTO TEDDER STREET, ACROSS BOBBY STOPPING POINTS: MARGATE - GAMALKHE THEMBALIHLE, EMOOLOMBENI, ENSAMUWINI, IKONGWENI, MARGATEIN TOWN, VILLAGE OF GATE PRIMARY, SOUTH COAST ACADEMY,
12.7	KZPRERC27249	3/1 - 1.4 GAMALAKHE TO MARGATE		
	ALTERNATE RO	UTE 2		
	FORWARD JOUI	RNEY		
	ALONG D202, TI 5 / VIENNA DR, E UVONGO — TUF OFF EN ROUTE SEASLOPES RD TURN LEFT INT( INTO AND ALON COLLINGWOOD RETIEF ST 67 — MC CULLUM RD AND ALONG MA ALONG TEDDEF DROP OFF NEX PUBLIC LIBRAR NORTH DR — 2 — 422 AND BAC LEFT INTO AND EMOYENI TAXI F	JRN LEFT INTO AND ALONG HİLLSIDE C SOND AVE / TURN RIGHT INTO AND ALCO RN RIGHT INTO AND ALONG WADEBRID RETURN TO UVONGO DR TURN RIGHT , TURN LEFT INTO AND ALONG BAUHAN D AND ALONG AZALEA ST 9, 93, TURN L IG WINGATE AVE, TURN LEFT INTO AND 184 44, TURN LEFT INTO AND ALONG ROO 184 44, TURN LEFT INTO AND ALONG ROO 89 — 1, TURN RIGHT INTO AND ALONG ROO 89 — 1, TURN RIGHT INTO AND ALONG ROO 84 25 SHEPSTONE AVE 10 — PICK UP TO MARGATE PRIVATE HOSPITAL TUR Y, TURN RIGHT INTO AND ALONG NORT ICK UP AND DROP OFF NEXT TO VILLAC K, TURN LEFT INTO AND ALONG NORT ALONG WARTSKI DR— PICK UP AND DI RANK.	ROUTE AS PER 1.4 ABOVE UP TO R620 AT ST MI RESC., NOLANGENI RD 5 — 84, FAIRWAY 1— 17 T NG MARINE DR, TURN RIGHT INTO AND ALONG Q GE RD, TURN LEFT INTO AND ALONG PIONEER R INTO AND ALONG R620 PICK UP AND DROP OFF JIA AVE 45, TURN RIGHT ONTO FIR AVE 10, TURN ETT INTO AND ALONG FLAMBOYANT AVE — PICK DALONG ALEXANDER AVE PICK UP AND DROP OF JALLY RD 36 —42 PICK UP AND DROP OFF EN RO ALONG ALEXANDER AVE PICK UP AND DROP OF JALLY RD 36 —42 PICK UP AND DROP OFF EN RO ALONG ALEXANDER AVE PICK UP AND DROP OFF ALLY RD 36 —42 PICK UP AND DROP OFF OF A LAWENSKI DR, TURN LEFT INTO AND ALONG LEF G JAN SMUTS AND BACK, PROCEED TO LOUIS AND DROP OFF AT SEASLOPES TURN RIGHT INT RN LEFT INTO AND ALONG MUNROE AVE 2 — 28 F H DR 26, TURN LEFT INTO AND ALONG STURTA E OF HAPPINESS — OR TURN RIGHT INTO AND 1 DR 27-2, PROCEED TO SEAVIEW RD 67 - 24, TU ROP OFF NEXT TO SHOPRITE — TURN RIGHT INT	TO VENICE DR / BERON DR / GRINDEWALD DR SOTEN DR 28, 32 - PICK UP AND DROP OFF AT D /UVONGO DR / D837 - PICK UP AND DROP ALONG R620 - TURN RIGHT INTO AND ALONG LEFT INTO AND ALONG BAUHANIA AVE 15, (UP AND DROP OFF EN ROUTE TURN LEFT FE N ROUTE - PROCEED INTO AND ALONG UTE - TURN RIGHT INTO AND ALONG ONARD ST, TURN RIGHT INTO AND ALONG PIET NIEKERK ST, TURN RIGHT INTO AND ALONG ONARD ST / BERMAN RD, TURN RIGHT INTO OTHA AVE 2 - 26, TURN LEFT INTO AND O AND ALONG WARTSKI DR- PICK UP AND DICKUP AND DROP OFF NEXT OT MARGATE JESSE DR, TURN LEFT INTO AND ALONG ALONG JENKINS, PROCEED TO CAMPBELL RD RN RIGHT INTO AND ALONG VALLEY RD, TURN
	RETURN ROUTE			
12.8		MALAKHE TOWNSHIP GENERALLY ALO 33 - 1.5 GAMALAKHE TO SOUTH COAST	NG THE FORWARD ROUTE IN REVERSE.	
	FORWARD ROU			
	FROM APPROVE ROAD, AT THE 1 ALONG P200, TU PICK UP AND DE	ED TAXI RANK IN GAMALAKHE, TURN LE 'RAFFIC CIRCLE, YIELD LEFT, PROCEEI JRN RIGHT INTO AND ALONG P55, PROC ROP OFF NEXT TO SOUTH COAST TOYC	EFT INTO AND ALONG RAY NKONYENI ROAD, PRO INTO AND ALONG D2125 WHICH BECOMES P482 CEED WITH P55, TURN RIGHT ONTO ROUND ABO DTA — RETURN AND TURN LEFT ONTO ROUND — ROP OFF ZONE — PICK UP AND DROP OFF AT SO	2, PROCEED WITH P482, TURN LEFT INTO AND UT, TURN LEFT TO SOUTH COAST TOYOTA — - ABOUT, TURN RIGHT INTO AND ALONG P55,
	RETURN JOURN	IEY		
			NG THE FORWARD ROUTE IN REVERSE.	
12.9		82 - 1.6 GAMALAKHE TO SHELLY BEACH	1	
	AT TRAFFIC, CIF	ED TAXI RANK IN GAMALAKHE TOWNSH RCLE YIELD LEFT, PROCEED TO D2125 V	IIP, TURN LEFT INTO AND ALONG RAY NKONYENI WHICH BECOMES P482, PROCEED WITH P482, CF IICHAEL'S — ON — SEA, ABRIE SPIES, ESKOM AN	ROSS P200 ONTO D202, TURN LEFT INTO AND
	RETURN JOURN	IEY		
	RETURN TO GA	MALAKHE TOWNSHIP GENERALLY FOLI	OWING THE FORWARD ROUTE IN REVERSE.	

		transport		GAZETTE
22		Department:		
		Transport		LGKZNG47-2023-FEB
	Manager State	Province of KwaZulu-Natal		REGION: ALL
12.10	KZPRERC27406	31 - 1.7 GAMALAKHE TO EXT 3, 7 & 8		
	FORWARD JOUR	RNEY		
	TRAFFIC CIRCLE PROCEED WITH LEFT INTO AND AVE, TURN LEFT FLAMBOYANT A	E YIELD LEFT, PROCEED INTO AND ALC P200, TURN LEFT INTO AND ALONG BC ALONG WARTSKI DR / ROOSEVELDT S INTO AND ALONG ALEXANDER AVENU VE, AZALEA ST 9, 93, BAUHANIA AVE 15	ET INTO AND ALONG RAY NKONYENI ROAD, PRO NG D2125 WHICH BECOMES P482, PROCEED WI DBBY LOCK, PROCEED TO SHEPSTONE AVENUE F — PICK UP AND DROP OFF EN ROUTE — TURN IE, TURN RIGHT INTO AND ALONG WINGATE AVE , TURN LEFT INTO AND ALONG FIR AVE 10, TURI CK UP AND DROP OFF EN ROUTE — TURN LEFT	ITH P482, TURN RIGHT INTO AND ALONG P200, - PICK UP AND DROP OFF EN ROUTE — TURN I RIGHT INTO AND ALONG TEDDER / JELLICOE ENUE, TURN RIGHT INTO AND ALONG N RIGHT INTO AND ALONG BAUHANIA AVE 45,
	RETURN ROUTE			
			NG THE FORWARD ROUTE IN REVERSE.	
12.11		29 - CHARTER SERVICE		
			IP TO POINTS WITHIN THE PROVINCE OF KWAZI	ULU — NATAL ONLY.
10.10		SETTING DOWN OF PASSENGERS ALO	NG THE ROUTE.	
12.12		78 - 1.1 GAMALAKHE TO MARGATE		
	FORWARD ROU			
	THE TRAFFIC CI BUSHYVALE RD ROUTE TURN LE LEFT INTO AND PROCEED WITH	RCLE YIELD LEFT, PROCEED INTO AND TURN LEFT INTO AND ALONG BOBBY EFT INTO AND ALONG LOUIS BOTHA AV ALONG TEDDER AVE, TURN RIGHT INT WARTSKI DR PICK UP AND DROP OFF	IP, TURN LEFT INTO AND ALONG RAY NKONYEN ALONG D2125 WHICH BECOMES P482, PROCEE LOCK, TURN RIGHT INTO AND ALONG TEDDER A E, TURN RIGHT INTO AND ALONG BOBBY LOCK, D AND ALONG ROOSEVELDT ST, PASS SEASLO PICK N PAY TURN LEFT INTO MARGATE / EMOYE	D WITH P482, TURN RIGHT INTO AND ALONG VE AND BACK PICK UP AND DROP OFF EN TURN RIGHT INTO AND ALONG LINKS RD, TURN PE PICK UP AND DROP OFF AT SEASLOPE CHECKERS - TURN RIGHT INTO AND ALONG
	RETURN JOURN	EY		
	RETURN TO GAI	MALAKHE TOWNSHIP GENERALLY ALO	NG THE FORWARD ROUTE IN REVERSE.	
12.13	KZPRERC274082	27 - 1.2 GAMALAKHE TO PORT SHEPST	DNE / SHELLY BEACH	
	FORWARD ROU	TE		
	WITH R620 PICK OFF NEXT TO PO TURN LEFT INTO SHEPSTONE JU	UP AND DROP OFF ALONG R620 TURN DRT SHEPSTONE HIGH SCHOOL, PORT D AND ALONG REYNOLDT ST, TURN LEF NIOR / SENIOR PRIMARY, SUID NATAL H	O ST MICHAEL'S USING KNOX GORE RD, TURN I RIGHT INTO AND ALONG R102, TURN LEFT INTO SHEPSTONE HOSPITAL, HIBISCUS HOSPITAL, T FT INTO AND ALONG DENNIS SHEPSTONE ST PIC HIGH SCHOOL RETURN AND TURN LEFT INTO AN NTO AND ALONG ESCOMBE ST / NELSON MANDE	D AND ALONG BAZLEY ST PICK UP AND DROP URN RIGHT INTO AND ALONG CONNOR ST, CK UP AND DROP OFF NEXT TO PORT ID ALONG RYDER ST PICK UP AND DROP OFF
	RETURN JOURN	EY		
	RETURN TO GAI	MALAKHE TOWNSHIP GENERALLY ALO	NG THE FORWARD ROUTE IN REVERSE.	
12.14	KZPRERC27408	76 - 1.3 GAMALAKHE TO PORT SHEPST	DNE	
	FORWARD ROU	TE		
	EMQOLOMBENI, INTO AND ALON LEFT INTO AND	NSANGWINI, MADLALA, OKHALWENI, T G L1025 AND BACK TO D916, AT THE TF	GHT INTO AND ALONG RAY NKONYENI RD, ( D91 HAFENI, QINABOUT, MSIKABA, RETURN AND PR AFFIC CIRCLE YIELD LEFT, PROCEED INTO AND N ROUTE TURN RIGHT INTO AND ALONG N2, TU	OCEED INTO AND ALONG D916, TURN LEFT ALONG D2125, WHICH BECOMES P482, TURN
	RETURN JOURN	EY		
	RETURN TO GAI	MALAKHE TOWNSHIP GENERALLY ALO	NG THE FORWARD ROUTE IN REVERSE.	
12.15	KZPRERC274092	25 - 1.4 GAMALAKHE TO PORT SHEPST	DNE	
	FORWARD ROU	TE		
	PROCEED TO D ROUTE PROCEE HLANGANANI PF LEFT INTO AND NEXT TO JAI HIN BACK PICK UP A AND ALONG DEI	2125 WHICH BECOMES P482, PROCEED D WITH BUSHYVALE RD, TURN LEFT IN IMARY / MERLEWOOD PRE- PRIMARY, ALONG UMZIMKHULU SUGAR MILL RD ID AND PORT SHEPSTONE SECONDAR ND DROP OFF NEXT TO PORT SHEPST NNIS SHEPSTONE ST - PICK UP AND DF	ET INTO AND ALONG RAY NKONYENI RD ( 0916 TO LAMALIA, TURN LEFT INTO AND ALONG BUS TO AND ALONG N2 AND BACK PICK UP AND DRC MARBURG SECONDARY, MARBURG PRIMARY, F (P464), TURN RIGHT INTO AND ALONG PELICAN / Y PROCEED WITH ALBERSVILLE RD, TURN RIGH ONE PRIMARY - TURN RIGHT INTO AND ALONG I OP OFF NEXT TO PORT SHEPSTONE JUNIOR / S PROCEED INTO PORT SHEPSTONE TAXI RANK.	HYVALE RD PICK UP AND DROP OFF EN DP OFF NEXT TO MERLEWOOD SECONDARY, 3A ENGAR PRIMARY, JAI HIND PRIMARY TURN / ALBERSVILLE RD PICK UP AND DROP OFF T INTO AND ALONG MBANGO VALLEY RD AND MEMORIAL / REYNOLDT ST, TURN RIGHT INTO SENIOR PRIMARY, SUID - NATAL HIGH SCHOOL –
	RETURN JOURN	EY		
	RETURN TO GAI	MALAKHE TOWNSHIP GENERALLY ALO	NG THE FORWARD ROUTE IN REVERSE.	

		transport	
245		transport Department:	GAZETTE
Th		Transport	LGKZNG47-2023-FEB
	Source SAME	Province of KwaZulu-Natal	REGION: ALL
12.16	KZPRERC27409	74 - 1, 5 GAMALAKHE TO MARGATE / IZOTSHA /	VUNGU /ST MICHAELS / SHELLY BEACH
	FORWARD ROU	TE	
	NSANGWINI, QIN AT MSIKABA, TU ONTO D21251 / F ALONG R620 / M ALONG P196 PIC SHELLY BEACH INTO AND ALON CHECKERS, MAI TURN RIGHT ON	IABOUT, ESIGEDLENI, KWAXABA, KWAMADLAL IRN RIGHT ONTO P55, TURN RIGHT ONTO R620 4482, TURN LEFT ONTO P200 PICK UP AND DRO ARINE DR , OR ALTERNATIVELY FROM LZOTSI X UP AND DROP OFF EN ROUTE TURN RIGHT PICK UP AND DROP OFF POPOSITE ESKOM, SI G UPLANDS / ERASMUS RD PICK UP AND DRO RGATE PRIVATE HOSPITAL - PROCEED ONTO '	O AND ALONG D916 - PICK UP COMMUTERS AT LNKULU, GUGULETHU, EMQOLOMBENI, A USING D916, RETURN AND TURN LEFT INTO AND ALONG L1025 PICK UP COMMUTERS PROCEED TO MARGATE / EXT 3, 7 & 8 OR ALTERNATIVELY FROM D916 PROCEED P OFF EN ROUTE TURN RIGHT ONTO R39 / P55 / LZOTSHA RD, TURN RIGHT INTO AND A PROCEED WITH P200, TURN RIGHT INTO AND ALONG N2, TURN LEFT INTO AND DNTO R102, TURN LEFT ONTO R620 – PICK UP AND DROP OFF EN ROUTE PROCEED TO RF BAY, ST MICHAEL'S, LVUNGU, MANABA TURN LEFT ONTO MARINE DR, TURN RIGHT OFF OPPOSITE OLD PRICE AND PRIDE, MARGATE POLICE STATION, PICK N PAY, /ARTSKI / LAWENSKI DR - TURN LEFT ONTO ROOSEVELDT / TEDDER / JELLICOE AVE, , TURN LEFT ONTO LOUIS BOTHA AVE, TURN RIGHT ONTO LAWENSKI / WARTSKI DR,
	RETURN JOURN	ΙΕΥ	
	RETURN TO GAI D2125 AND D916		FORWARD ROUTE IN REVERSE USING MAINLY R620, R102, P196, P200 AND P482 /
12.17	KZPRERC274136	66 - 1.1 GAMALAKHE TO PORT SHEPSTONE	
	FORWARD JOUF	RNEY	
	TRAFFIC CIRCLE TURN RIGHT INT L 1025, RETURN UP AND DROP C SKOGHEIM — TI DROP OFF NEXT TURN RIGHT INT WATTLE DR, TU ALONG DEEP V/	E, YIELD LEFT, PROCEED INTO AND ALONG D2 TO AND ALONG RAY NKONYENI ROAD, TURN R AND TURN LEFT INTO AND ALONG 02125, WHI DFF NEXT TO IZOTSHA PRIMARY — PROCEED N JRN LEFT INTO AND ALONG N2 — PICK UP ANI TO HLANGANANI PRIMARY — RETURN TO N2 TO AND ALONG PINE ST — PICK UP AND DROP RN LEFT INTO AND ALONG PALM DR, N2, PROC ALE RD — PICK UP AND DROP OFF NEXT TO M. - PICK UP AND DROP OFF NROUTE — PROC	AND ALONG RAY NKONYENI ROAD (0916 PROCEED WITH RAY NKONYENI ROAD, AT 25 OR ALTERNATIVELY, FROM APPROVED TAXI RANK IN GAMALAKHE TOWNSHIP, GHT INTO AND ALONG 11025 — PICK UP AND DROP OFF EN ROUTE — PROCEED WITH 2H BECOMES P482, PROCEED WITH P482, TURN LEFT INTO AND ALONG P200 — PICK UTH P200 — PICK UP AND DROP OFF ALONG P200 EG IZOTSHA, EMNOAMULEZWENI, DROP OFF NEXT TO MERLEWOOD SECONDARY — PROCEED WITH N2 — PICK UP AND AND TURN LEFT INTO AND ALONG PAIM DR. TURN LEFT INTO AND ALONG WATTLE DR, OFF NEXT TO MERLEWOOD PRIMARY AND MERLEWOOD PRE-PRIMARY — RETURN TO EED TO MARBURG — PICK UP AND DROP OFF EN ROUTE — TURN LEFT INTO AND RBURG SECONDARY — RETURN AND TURN LEFT INTO AND ALONG N2, P196 (MAIN ED WITH P196, TURN LEFT INTO AND ALONG SLIPWAY ST, TURN RIGHT INTO PORT
	RETURN JOURN	EY	
	RD TURN RIGHT OFF NEXT TO HI ALONG PINE ST ALONG WATTLE ALONG P200, TU LL 025 PICK UP AND DROP OFF	I INTO AND ALONG N2 — PICK UP AND DROP C LANGANANI PRIMARY — RETURN INTO AND AL — PICK UP AND DROP OFF NEXT TO MERLEW DR, PALM DR, N2, AT MARBURG TURN RIGHT IRN RIGHT INTO AND ALONG P482, PROCEED AND DROP OFF ALONG 1.41025 — RETURN AN	T INTO AND ALONG SLIPWAY ST, TURN RIGHT INTO AND ALONG P196 (MAIN HARDING FF NEXT TO MERLEWOOD SECONDARY — PROCEED WITH N2 — PICK UP AND DROP ONG N2, TURN LEFT INTO AND ALONG PALM DR, WATTLE OR, TURN RIGHT INTO AND OD PRIMARY AND MERLEWOOD PRE — PRIMARY, RETURN AND TURN LEFT INTO AND NTO AND ALONG P200 — PICK UP AND DROP OFF ALONG P200 — PROCEED INTO AND 0 D2125 / RAY NKONYENI ROAD, TURN RIGHT INTO AND ALONG LL 025, PROCEED WITH TURN RIGHT INTO AND ALONG D916, TURN LEFT INTO AND ALONG DL 089 — PICK UP D AND ALONG D916, TURN RIGHT INTO AND ALONG A2413, A2410, A2409, A2408, A2407
12.18	KZPRERC274136	66/1 - 1.1 GAMALAKHE TO PORT SHEPSTONE	
	ALTERNATE RO	UTE 1	
	CRESTON COLL TURN RIGHT INT RETURN INTO A AND ALONG DEI SHEPSTONE ST LEFT INTO AND	EGE — PICK UP AND DROP OFF ALONG D440 - TO AND ALONG RI 02, TURN LEFT INTO AND AL ND ALONG BAZLEY ST — TURN RIGHT INTO AT VIIS SHEPSTONE ST — PICK UP AND DROP OI , TURN LEFT INTO AND ALONG VOORTREKKEF	AS PER 1.1 ABOVE UP TO SKOGHEIM, TURN RIGHT INTO AND ALONG D440 TO - TURN LEFT INTO AND ALONG MARINE DR PICK UP AND DROP OFF ALONG R620 — ING BAZLEY ST PICK UP AND DROP OFF NEXT TO PORT SHEPSTONE HOSPITAL — D ALONG CONNOR ST, TURN LEFT INTO AND ALONG REYNOLDT ST, TURN LEFT INTO F NEXT TO PORT SHEPSTONE JUNIOR / SENIOR PRIMARY — PROCEED WITH DENNIS ST — PICK UP AND DROP NEXT TO SUID — NATAL HIGH SCHOOL —RETURN AND TURN TO AND ALONG RYDER ST — PICK UP AND DROP OFF NEXT TO SHOPRITE AND TOTAL
	RETURN JOURN	EY	
	RETURN TO GAI	MALAKHE TOWNSHIP GENERALLY ALONG THE	FORWARD ROUTE IN REVERSE.
12.19	KZPRERC274136	66/2 - 1.1 GAMALAKHE TO PORT SHEPSTONE	
	ALTERNATE RO	UTE 2	
	WHITE CITY — F EN ROUTE — RE HIND AND PORT	PICK UP AND DROP OFF NEXT TO COVENANT O ETURN TO WHITE CITY, CROSS P464 AND JOIN	AS PER 1.1 ABOVE UP TO MARBURG, PROCEED INTO AND ALONG P464, PROCEED TO HURCH — PROCEED INTO AND ALONG STRELITZIARD ST — PICK UP AND DROP OFF PELICAN ST, TURN RIGHT ONTO ALBERSVILLE RD — PICK UP AND DROP OFF NEXT JAI ALBERSVILLE RD, TURN LEFT INTO AND ALONG MEMORIAL / REYNOLDT ST, TURN IXI RANK
	OR		
	ALTERNATIVELY	1	
	PICK UP AND DF	ROP OFF EN ROUTE - PROCEED WITH DL 014	AS PER 1.1 ABOVE UP TO SKOGHEIM, TURN LEFT INTO AND ALONG D247, DL 014 — IND TURN RIGHT INTO AND ALONG N2 — PICK UP AND DROP OFF EN ROUTE — TURN PWAY ST, TURN RIGHT INTO PORT SHEPSTONE TAXI RANK.
	RETURN JOURN	ΙEΥ	
	RETURN TO GAI	MALAKHE TOWNSHIP GENERALLY ALONG THE	FORWARD ROUTE IN REVERSE.

1		4		- ·
		transport		GAZETTE
- Ch		Department:		LGKZNG47-2023-FEB
		Transport		REGION: ALL
	SAUGURE SAUG	Province of KwaZulu-Natal		
12.20	KZPRERC27413	66/3 - 1.1 GAMALAKHE TO PORT SHEPS	TONE	
	ALTERNATE RO	UTE 3		
	TURN RIGHT IN TO SOUTH COA LEFT INTO AND TURN LEFT IN NEXT TO RADIO	TO AND ALONG P55, TURN RIGHT ONTO ST TOYOTA — RETURN ONTO ROUND ALONG R620, TURN LEFT INTO AND AL TO AND ALONG ENTERPROSE / LALA F SUNNY SOUTH, UGU MUNICIPALITY D ELL DR, PROCEED INTO AND ALONG D	IIP, FOLLOW ROUTE AS PER 1.1 ABOVE UP TO IZ D ROUND ABOUT, TURN LEFT ONTO SOUTH CC ABOUT, TURN RIGHT INTO AND ALONG P55 ONG UMDONI ST / HAAKON ST / SANDDUNE LN A ID, TURN RIGHT INTO AND ALONG RANGE RD, L/ ISASTER MANAGEMENT CENTRE PROCEED W ENNIS SHEPSTONE ST, TURN LEFT INTO AND AL	DAST TOYOTA — PICK UP AND DROP OFF NEXT PICK UP AND DROP OFF EN ROUTE — TURN AND BACK PICK UP AND DROP OFFEN ROUTE ALA RD, ALESUND RD PICK UP AND DROP OFF TITH N2, TURN LEFT INTO AND ALONG QUARRY
	OR			
	ALTERNATIVEL	1		
	OFF ALONG LL ( N2 — PICK UP A	25 — TURN RIGHT INTO AND ALONG P	FINTO AND ALONG MAIN HARDING RD — PICK U	ND ALONG P200, TURN RIGHT INTO AND ALONG
	RETURN JOURN	EY		
	FROM APPROVE	ED TAXI RANK IN PORT SHEPSTONE RE	TURN TO GAMALAKHE TOWNSHIP GENERALLY	ALONG THE FORWARD ROUTE IN REVERSE.
12.21	KZPRERC27413	66/4 - 1.1 GAMALAKHE TO PORT SHEPS	STONE	
	ALTERNATE RO	UTE 4		
	INTO AND ALON AND DROP OFF AND ALONG SE. INTO AND ALON INTO AND ALON AND ALONG MK INTO AND ALON R102, TURN RIG PICK UP AND DF PICK UP AND DF	G ROBIN RD / STRELITZIA RD / JACARA ALONG R620 - TURN LEFT INTO AND AI WARD LN 57, KING HARON RD 5, R620 G ABINGDON ST — PICK UP AND DROF G OLD DURBAN RD OR MGAZI AVENUE HUHLWA RD / MDONI RD, TURN RIGHT G COMMERCIAL RD, PROCEED AND TU HT INTO AND ALONG AIKEN ST — PICK 30P OFF ALONG P464 — PROCEED WID	V ROUTE AS PER 1.1 ABOVE UP TO IZOTSHA, TU INDA RD, PROCEED INTO AND ALONG STOTT ST LONG LENA RD / HARRISON DR, TURN LEFT INTO, R102 —PICK UP AND DROP OFF NEXT TO POR OFF NEXT TO SPAR SUPERMARKET AND ALON 5, PROCEED TO PARK RD OR TURN LEFT INTO AN INTO AND ALONG RETHMAN DR, R102 OR FROM YRN LEFT INTO AND ALONG R102 — PICK UP ANI UP AND DROP OFF ALONG AIKEN ST — TURN R IN P464, TURN LEFT ONTO PELICAN ST, TURN RI ND ALONG MEMORIAL / REYNOLDT ST, TURN RI	, TURN LEFT INTO AND ALONG R620 — PICK UP O AND ALONG UMDONI RD 7, TURN RIGHT INTO T SHEPSTONE COUNTRY CLUB — TURN LEFT IG ABINGDON ST - RETURN AND TURN RIGHT ND ALONG MICHWOOD RD, TURN RIGHT INTO I RETHMAN DR. PROCEED AND TURN RIGHT D DROP OFF ALONG R102 — PROCEED WITH RIGHT INTO AND ALONG SHOOTER'S HILL — IGHT INTO AND ALONG ALBERSVILLE RD —
	RETURN JOURN	EY		
				DRWARD ROUTE IN REVERSE.
12.22	KZPRERC27413	66/5 - 1.1 GAMALAKHE TO PORT SHEPS	TONE	
	ALTERNATE RO	UTE 5		
	PROCEED WITH P196, TURN LEF TURN LEFT INTO ALONG CRESCE	P55, TURN LEFT INTO AND ALONG R6 T INTO AND ALONG PROTEA ST, CROS O AND ALONG OCEAN VIEW TO RA ENG INT ST, CROSS P464, TURN LEFT INTO	S P464, PROCEED INTO AND ALONG DAIRY ST, 1 AR PRIMARY — PICK UP AND DROP OFF EN RO AND ALONG DEEP VALE RD / ANDREASON ST —	O AND ALONG N2, TURN LEFT INTO AND ALONG TURN RIGHT INTO AND ALONG FRIESLAND DR, UTE — RETURN AND TURN LEFT INTO AND
	RETURN JOURN	EY		
			NG THE FORWARD ROUTE IN REVERSE.	
12.23	KZPRERC27424	93 - 1.4 GAMALAKHE TO MARGATE		
	ALTERNATE RO	UTE 1		
	FORWARD JOUR	RNEY		
	TURN LEFT INTO KWAMADLALA – INTO AND ALON ALONG R620, TL TO PAVILLION A FROM APPROVE BUCKINGHAM R LONG BEACH S <sup>°</sup> RANK.	D AND ALONG D916 — PICK UP AND DF – TURN RIGHT INTO AND ALONG A2407 G L1025 — PICK UP AND DROP OFF EN JRN LEFT INTO AND ALONG MARINE DF ND MARGATE POLICE STATION — TUR 20 TAXI RANK IN GAMALAKHE, FOLLOW D, TURN LEFT INTO AND ALONG MITCH F, TURN RIGHT INTO AND ALONG R620	V ROUTE AS PER 1.4 ABOVE UP TO D916, TURN L IOP OFF AT GUGULETHU, SANGWENI, OKHALWE Y, A2408, A2409, A2410 AND A2413, RETURN AND I ROUTE PROCEED AND TURN RIGHT INTO AND A TURN RIGHT INTO AND ALONG UPLANDS / E N LEFT INTO AND ALONG R620, TURN LEFT INTO Y ROUTE AS PER 1.4 ABOVE UP TO P55 (SOUTH / IELL / GREY / QUEEN ST, TURN RIGHT INTO AND — PICK UP AND DROP OFF ALONG R620 PROCE	ENI, ENSANGWINI, EMQOLOMBENI, AND PROCEED INTO AND ALONG D916, TURN LEFT ALONG P55, R620 PICK UP AND DROP OFF ERASMUS ST— PICK UP AND DROP OFF NEXT D EMOYENI TAXI RANK OR ALTERNATIVELY COAST MALL ), TURN RIGHT INTO AND ALONG J ALONG BUGLE RD, TURN LEFT INTO AND A
	RETURN JOURN	EY		
	RETURN TO GA	MALAKHE GENERALLY ALONG THE FO	RWARD ROUTE IN REVERSE.	

<b>X</b>	A 14			
		transport		GAZETTE
- QL		Department:		LGKZNG47-2023-FEB
		Transport Province of KwaZulu-Natal		REGION: ALL
	State	Province of Kwazulu-Natai		
12.24	KZPRERC27424	93/2 - 1.4 GAMALAKHE TO MARGATE		
	ALTERNATE RO	UTE 3		
	FORWARD JOU	RNEY		
	LEFT INTO AND PICK UP AND DI AND ALONG BO LEFT INTO AND SEASLOPE, MAI AND ALONG HA ALONG STEYNS RIGHT INTO ANI INTO AND ALON TURN LEFT INTO 29, RIDGE RD 9,	ALONG WINGATE AVE, TURN RIGHT INT ROP OFF EN ROUTE — TURN LEFT INTO NZAIER ST 20, TURN RIGHT INTO AND AI ALONG LOUIS BOTHA 8 TO LEONARD RI RGATE SPORT'S SCHOOL TURN LEFT I RCOURT ST, TURN LEFT INTO AND ALON 5 RD, PROCEED TO MOURANTE RD, TURI D ALONG WARTSKI / LAWENSKI DR 63, TI IG TURNBULL RD — PICK UP AND DROP 2 AND ALONG MARINE DR OR ALTERNAT 1, TURN LEFT INTO AND ALONG CHURC	O AND ALONG ALEXANDER AVE, TURN RIGHT I AND ALONG PETER RD, TURN RIGHT INTO AND ONG FREDERICK RD 79, 49, 26, TURN LEFT INT 5 53, TURN LEFT INTO AND ALONG SHEPSTONE NTO AND ALONG LAWENSKI DR, TURN RIGHT IN NG KRUGER RD, TURN LEFT INTO AND ALONG B N RIGHT INTO AND ALONG HARCOURT ST, TURN URN RIGHT INTO AND ALONG WINDSOR AVE 1	ALONG CHRISTOPHER RD, TURN RIGHT INTO O AND ALONG VAN RIEBEECK ST 51, 94, TURN AVE — PICK UP AND DROP OFF NEXT TO NTO AND ALONG O'RELLY RD, TURN LEFT INTO BROWN'S RD, AND BACK TURN RIGHT INTO AND N RIGHT INTO AND ALONG O'REILLY RD, TURN TO ELGIN PL. CARILSE CRESC, TURN RIGHT ONAL RD 197, 185 TO MARINE DR 197, 160, AD RD, TURN LEFT INTO AND ALONG ASTOR LN
	RETURN ROUTE	Ξ		
		MALAKHE GENERALLY ALONG THE FOR	WARD ROUTE IN REVERSE.	
12.25	-	93/3 - 1.4 GAMALAKHE TO MARGATE		
	ALTERNATE RO			
	FORWARD JOU			
	INTO AND ALON PROCEED WITH LOCK, TURN LE ONTO QUARRY R620 — PICK UF UPLANDS / ERA	IG P520, TURN RIGHT INTO AND ALONG I IMZOBE RD, TURN LEFT INTO AND ALON FT ONTO LINKS RD / TEDDER AVE, PROC RD — PICK UP AND DROP OFF AT EXTEI > AND DROP OFF ALONG R620 - TURN LE SMUS RD — PICK UP AND DROP OFF NE ROP OFF NEXT TO PICK N PAY — TURN I	ROUTE AS PER ROUTE 1.4 UP TO LAMALIA, TUP D337, PROCEED TO MZOBE RD — PICK UP AND IG D337 / P520, TURN RIGHT INTO AND ALONG F ZEED AND TURN LEFT ONTO ALEXANDER AVE, NSION 8 — RETURN AND TURN LEFT INTO AND ETT INTO AND ALONG MARINE DR— PICK UP AN EXT TO PAVILLION AND MARGATE POLICE STATI LEFT INTO EMOYENI TAXI RANK.	DROP OFF EN ROUTE — RETURN AND 2200, TURN LEFT INTO AND ALONG BOBBY TURN RIGHT ONTO WINGATE AVE, TURN LEFT ALONG SEASLOPE RD, TURN RIGHT ONTO ID DROP OFF EN ROUTE — TURN RIGHT ONTO
	RETURN TO EX	T 3 & 7, KWANOSITHA AND GAMALAKHE	GENERALLY ALONG THE FORWARD ROUTE IN F	REVERSE.
12.26	KZPRERC27424	93/4 - 1.4 GAMALAKHE TO MARGATE		
	ALTERNATE RO	UTE 5		
	FORWARD JOU	RNEY		
	LUSTRE PLATIN PIONEER RD, TI CRANE RD, TUF SETTLERS RD, I TO CHIDDINGST	IG, EZINSIMBINI, AND CHRISTIAN COLLE( JRN LEFT INTO AND ALONG JULIA RD, TI IN LEFT INTO AND ALONG CAPTAIN DAVI RETURN TO CAPTAIN DAVIES RD, TURN IONE RD, RETURN TO PIONEER RD, TUR	R 1.4 UP TO LAMALIA, TURN RIGHT ONTO AND A GE TURN LEFT INTO AND ALONG PIONEER RD / URN RIGHT INTO AND ALONG CHARLES ADAMS IES RD, TURN RIGHT INTO AND ALONG HALSTE RIGHT INTO AND ALONG JOHN CAVE RD — PICI IN LEFT INTO AND ALONG P35 - PICK UP AND DF ONG R620 / MARINE DR. PROCEED TO MARGAT	TOMLEY RD / KEMBLE RD, PROCEED TO RD, TURN LEFT INTO AND ALONG JOHN RD RD, TURN LEFT INTO AND ALONG K UP AND DROP OFF EN ROUTE — PROCEED ROP OFF EN ROUTE- PROCEED AND TURN
	RETURN JOURN	NEY		
		MALAKHE GENERALLY ALONG THE FOR		
12.27		91 - 1.2 GAMALAKHE TO PORT SHEPSTO	NE	
	FORWARD JOU	RNEY		
	ROUTE PROCEL AND ALONG QU AND DROP OFF FREEWAY AT M TURN RIGHT IN ALONG WINGAT AND DROP OFF MIDDLE SCHOO WARTSKI DR — OFF NEXT TO S — PROCEED W AND DROP OFF	ED TO MZOBE RD, TURN LEFT INTO AND ARRY RD (EXTENSION 8) — PICK UP AN EN ROUTE — RETURN AND PROCEED V ARBURG, TURN LEFT INTO AND ALONG TO PORT SHEPSTONE TAXI RANK OR AL E AVENUE, TURN LEFT INTO AND ALONG EN ROUTE — TURN LEFT INTO AND ALONG L — TURN LEFT INTO AND ALONG LOUS PICK UP AND DROP OFF NEXT TO SEAS JARGATE POLICE STATION AND PAVILLIC I RIGHT INTO AND ALONG R620 — PICK U OUTH COAST TOYOTA — RETURN AND T TH POS, TURN LEFT INTO AND ALONG R67	VITH QUARRY RD, TURN LEFT INTO AND ALONG N2, P196 — PICK UP AND DROP OFF ALONG PI TERNATIVELY FOLLOW ROUTE AS PER 1.2 ABO 3 ALEXANDER AVENUE, TURN RIGHT INTO AND NG ROOSEVELDT ST / CHRISTOPHER ST / LION 8 BOTHA AVENUE, TURN RIGHT INTO AND ALON IOPE, MARGATE HOSPITAL, CHECKERS — PRO ON TURN LEFT INTO AND ALONG UPLANDS RD UP AND DROP OFF ALONG R620 — TURN LEFT I TURN RIGHT INTO AND ALONG P55 — PICK UP A	ID ALONG WINGATE AVENUE, TURN LEFT INTO LEFT INTO AND ALONG QUARRY RD — PICK UP SEASLOPE RD / WINGATE AVENUE / R61, EXIT 36 —TURN LEFT INTO AND ALONG SLIPWAY ST, VE UP TO QUARRY RD, TURN RIGHT INTO AND ALONG JELLICOE / TEDDER AVENUE PICK UP UEL ST — PICK UP AND DROP OFF NEXT TO IG WARTSKI / LAWENSKI DR, PROCEED WITH CEED TO ERASMUS ST — PICK UP AND DROP ), MARINE DR — PICK UP AND DROP OFF EN NTO AND ALONG P55 — PICK UP AND DROP ND DROP OFF NEXT TO SOUTH COAST MALL TURN RIGHT INTO AND ALONG R102 — PICK UP OFF NEXT TO P.S. POST OFFICE, TOTAL

		<b>transport</b> Department: Transport <b>Province of KwaZulu-Natal</b>	GAZETTE LGKZNG47-2023-FEB REGION: ALL
12.28	KZPRERC27427	38 - 1.3 GAMALAKHE TO PORT SHEPSTONE	
	FORWARD JOUI		
	FROM APPROVI PROCEED TO D AVENUE / QUAP JOIN R61, EXIT I GAMALAKHE, FC ALONG ALEXAN AVENUE — TURI / WARTSKI DR— DROP OFF NEX SHOPRITE, PRIC DR — TURN RIG DR = TURN RIG DR = TURN RIG DR = TURN RIG DR = TURN RIG DR = TURN RIG DR = TURN RIG DR = TURN RIG DR = TURN RIG DR = TURN RIG DR = TURN RIG DR = TURN RIG DR = TURN RIG DR = TURN RIG DR = TURN RIG DR = TURN RIG DR = TURN RIG DR = TURN RIG DR = TURN RIG DR = TURN RIG DR	ED TAXI RANK IN GAMALAKHE, TURN LEFT IN 2125 WHICH BECOMES P482, PROCEED TO LA IRY RD — PICK UP AND DROP OFF AT EXTENS FREEWAY AT MARBURG, TURN LEFT INTO AN TO AND ALONG SLIPWAY RD TURN RIGHT IN DULOW ROUTE AS PER 1.3 ABOVE UP TO GUA DER AVENUE, TURN RIGHT INTO AND ALONG N RIGHT INTO AND ALONG LINKS RD, TURN LE PICK UP AND DROP OFF AT SEASLOPE / MAH TO MARGATE POLICE STATION / PAVILION – CE AND PRIDE — TURN LEFT INTO AND ALONG BIRD PARK, UVONGO, ST MICHAEL - ON — SE RN LEFT ONTO ROUND ABOUT, PROCEED TO JRN LEFT ONTO ROUND ABOUT, PROCEED TO JRN LEFT ONTO ROUND AND ALONG R620 — PI G BAZLEY ST — PICK UP AND DROP OFF NEX ICK UP AND DROP OFF ALONG BAZLEY ST — TONE ST. TURN LEFT INTO AND ALONG RYDE ' INTO PORT SHEPSTONE TAXI RANK.	O AND ALONG RAY NKONYENI ROAD, PROCEED TO TRAFFIC CIRCLE, YIELD LEFT, MALIA, TURN RIGHT INTO AND ALONG P200, TURN LEFT INTO AND ALONG WINGATE SION 8 — RETURN AND TURN LEFT INTO AND ALONG WINGATE AVENUE / SEASLOPE RD, D ALONG N2, TURN RIGHT INTO AND ALONG P196 — PICK UP AND DROP OFF EN ROUTE O PORT SHEPSTONE TAXI RANK OR ALTERNATIVELY FROM APPROVED TAXI RANK IN RRY RD, TURN RIGHT INTO AND ALONG WINGATE AVENUE, TURN LEFT INTO AND JELLICOE / TEDDER AVENUE — PICK UP AND DROP OFF ALONG JELLICOE / TEDDER FT INTO AND ALONG BOBBY LOCK, LOUIS BOTHA AVENUE, TURN RIGHT INTO LAWENSKI IGATE HOSPITAL / CHECKERS — PROCEED INTO AND ALONG ERASMUS RD PICK UP AND - TURN LEFT INTO AND ALONG UPLANDS RD — PICK UP AND DROP OFF ALONG MARINE 620 PICK UP AND DROP OFF ALONG RE20 IE CROSSROADS, SPAR SUPERMARKET, A, ABRIE SPIES, ESKOM, SHELLY BEACH, PROCEED WITH R620, TURN LEFT INTO AND SOUTH COAST TOYOTA — PICK UP AND DROP OFF NEXT TO CAMPINE DR, PROCEED WITH MARINE DR — PICK UP AND DROP OFF ALONG MARINE 620 PICK UP AND DROP OFF ALONG RE20 IE CROSSROADS, SPAR SUPERMARKET, A, ABRIE SPIES, ESKOM, SHELLY BEACH, PROCEED WITH R620, TURN LEFT INTO AND SOUTH COAST TOYOTA — PICK UP AND DROP OFF NEXT TO SOUTH COAST MALL — CK UP AND DROP OFF ALONG R620 — TURN RIGHT INTO AND ALONG R102, TURN LEFT T TO PORT SHEPSTONE HOSPITAL — RETURN AND TURN LEFT INTO AND ALONG TURN LEFT INTO AND ALONG CONNOR / MC ARTHUR ST, TURN RIGHT INTO AND ALONG A ST — PICK UP AND DROP OFF NEXT TO SOUTH COAST MALL — A ST — PICK UP AND DROP OFF NEXT TO SOUTH COAST MALL — CK UP AND DROP OFF ALONG R620 — TURN RIGHT INTO AND ALONG R102, TURN LEFT T TO PORT SHEPSTONE HOSPITAL — RETURN AND TURN LEFT INTO AND ALONG TURN LEFT INTO AND ALONG CONNOR / MC ARTHUR ST, TURN RIGHT INTO AND ALONG A ST — PICK UP AND DROP OFF NEXT TO SHOPRITE AND TOTAL GARAGE PROCEED
12.29	KZPRERC27428	36 - 1.4 GAMALAKHE TO MARGATE	
	UP AND DROP C INTO AND ALON ALONG MARINE TO PAVILLION / TAXI RANK RETURN JOURN	DFF EN ROUTE — RETURN AND LEFT INTO AN G D202, TURN RIGHT INTO AND ALONG R620, DR— PICK UP AND DROP OFF EN ROUTE — MARGATE POLICE STATION — -PICK UP AND IEY	TO AND ALONG RAY NKONYENI RD, L1025 — PICK D ALONG D2125, TURN LEFT INTO AND ALONG D2125, PROCEED TO P482, PROCEED PROCEED WITH R620 — PICK UP AND DROP OFF ALONG R620 —TURN LEFT INTO AND URN RIGHT INTO AND ALONG UPLANDS / ERASMUS ST PICK UP AND DROP OFF NEXT DROP OFF NEXT TO PICK N PAY - TURN LEFT INTO AND ALONG R620 INTO MARGATE
12.30		MALAKHE TOWNSHIP GENERALLY ALONG TH 34 - 1.8 GAMALAKHE TO MARGATE BY WAY OI	
	P200 — PICK UP ONTO MARINE I P196/ MAIN HAR ONTO RYDER S BAZLEY ST - PIC PICK UP & DROI OPPOSITE ZEBB RIGHT ONTO P5 MOTORS ETC - SOUTH COAST & DROP OFF AT ENKONGWENI, RD, PROCEED C TO ALEX&ER RI COMMUTERS A' AVE 10 — PICK FLAMBOYANT A TURN RIGHT ON	ED TAXI RANK IN GAMALAKHE TOWNSHIP, TU & DROP OFF AT IZOTSHA, EMNQAMULEZWE DR TO PORT SHEPSTONE) SKOGHEIM - TURN DING RD/ NELSON M&ELA DR - PICK UP & DR TREET, TURN RIGHT ONTO DENNIS SHEPSTO XW UP & DROP OFF OPPOSITE OGWINI WATEF OFF OPPOSITE BATTERY CENTRE - RETURN TA, UGU REGIONAL OFFICE, NASH SERVICE S (5, TURN LEFT ONTO ROUND - ABOUT, PROCE PICK UP & DROP OFF OPPOSITE SOUTH COA' MALL PICK UP & DROP OFF ZONE - PICK UP & SHELLY BEACH, OPPOSITE SOUTH COA' MALL PICK UP & DROP OFF ZONE - PICK UP & SHELLY BEACH, OPPOSITE SCMM, SURF FA - TURN LEFT ONTO MARINE DR PICK UP & DR' NTO WARTSKI/ LAWENSKI DR, TURN LEFT O' 1, TURN RIGKI / LAWENSKI DR, TURN LEFT O' 1, TURN RIGKI COMMUTERS EN ROUTE - T UP & DROP OFF COMMUTERS EN ROUTE - M W & 3, WATTLE RD, FIR AVE, TURN RIGHT ONT	RN LEFT ONTO D916, TURN LEFT ONTO D2125 WHICH BECOMES P482, TURN LEFT ONTO NI (OR ALTERNATIVELY TURN RIGHT ONTO D440 TO CRESTON COLLEGE, TURN LEFT RIGHT ONTO N2 AT MARBURG - PICK UP & DROP OFF AT MARBURG - TURN LEFT ONTO OP OFF OPPOSITE BATES, MARBURG CLINIC, BP GARAGE, TAJ HOTEL - TURN RIGHT NE/ MITCHELL DR, TURN LEFT ONTO ARTHUR ST/ CONNOR ST, TURN RIGHT ONTO SUPPLY, HIBISCUS & PORT SHEPSTONE HOSPITAL, TURN LEFT ONTO COOLEY ST - I TO BAZLEY ST, TURN RIGHT ONTO AND ATHUR ST/ CONNOR ST, TURN RIGHT ONTO SUPPLY, HIBISCUS & PORT SHEPSTONE HOSPITAL, TURN LEFT ONTO COOLEY ST - I TO BAZLEY ST, TURN RIGHT ONTO RIOZ, TURN LEFT ONTO R620 - PICK UP & DROP OFF TATION, MAC DONALD FARM, DAWN VIEW, BEACH TERMINUS, MYOLA, DR INN - TURN ED TO SOUTH COAST TOYOTA, BMW, HINO, PG GLASS, SIGNL&, MIDAS, GENERAL ST TOYOTA - RETURN TO ROUND - ABOUT, TURN RIGHT ONTO P55 - TURN LEFT ONTO DROP OFF - RETURN & TURN LEFT ONTO P55, TURN RIGHT ONTO BAS, GENERAL ST TOYOTA - RETURN TO ROUND - ABOUT, TURN RIGHT ONTO DRD PARK, MANABA, PO OFF IN MARGATE TOWN TURN RIGHT ONTO UPL&S RD, TURN RIGHT ONTO ERASMUS ITO ROOSEVELDT ST, TURN RIGHT ONTO JELLICOE/ TEDDER ST, PROCEED STRAIGHT PE RD, TURN LEFT ONTO SUMARY RD - PICK UP & DROP OFF D WINGATE AVE, CROSS WINGATE AVE ONTO BAUHANIA AVE 45, TURN LEFT ONTO FIR URN LEFT ONTO BAUHANIA AVE 15, TURN LEFT ONTO AZALEA ST 9, 31, LEFT ONTO D BAUHANIA AVE, TURN LEFT ONTO MINGATE AVENUE, TURN LEFT ONTO ALEX&ER RD, I PETER ST/ CHRISTOPHER ST/ PAUL RD/ ARTHUR ST/ LIONEL ST OR VAN RIEBEEK ST - TURN LEFT ONTO PINE ONTO WINGATE AVENUE, TURN LEFT ONTO ALEX&ER RD, I PETER ST/ CHRISTOPHER ST/ PAUL RD/ ARTHUR ST/ LIONEL ST OR VAN RIEBEEK ST - TURN LEFT ONTO DAWN AVE
12.31		32 - 1.6 GAMALAKHE TO PORT SHEPSTONE	
12.31	FORWARD JOUI FROM APPROVI RIGHT ONTO UF WARTSKI DRIVE AVE, TURN LEFT LEFT INTO & AL QUARRY RD, TURN RIGH ALONG TEDDEF SEASLOPES, MJ DR TURN RIGHT DROP NEXT TO CONNOR ST, TL SHEPSTONE JU	ENEY ED TAXI RANK IN GAMALAKHE, MARGATE GAN 2, MARGATE - GAMALAKHE TAXI ASSOCIATIO 2, S/ ERASMUS RD - PICK UP COMMUTERS ( 5 - PICK UP & DROP OFF NEXT TO PICK N PAY INTO & ALONG ALEXER AVE - PICK UP & DD ONG QUARRY RD, PROCEED TO EXT 8 PICKU JRN RIGHT INTO & ALONG WINGATE AVE, TUP AND ALONG ALEXE MAYE, TURN RI A AVE, TURN RIGHT INTO & ALONG ROOSEVEI ARGATE HOSPITAL, SHOPRITE, PROCEED TO INTO & ALONG RÊ20 - PICK UP & DROP OFF / PORT SHEPSTONE HIGH SCHOOL, PORT SHE IRN LEFT INTO & ALONG REYNOLDT ST, TURH NIOR / SENIOR PRIMARY / SUID NATAL HIGH S	IALAKHE TAXIS PROCEED TO MARGATE USING ANY APPROVED ROUTE TO MARGATE & VIS TAXIS, PICK UP PASSENGERS FROM MARGATE TOWN USING MARINE DR, TURN IPPOSITE PRICE & PRIDE, SHOPRITE, MARGATE POLICE STATION, PROCEED TO - TURN LEFT ONTO ROOSEVELDT ST, TURN RIGHT INTO & ALONG TEDDER/ JELLICOE IOP OFF EN ROUTE - TURN RIGHT INTO & ALONG SEASLOPES / WINGATE AVE, TURN 9 & DROP OFF BEYOND / AT OR NEAR THE TESTING GROUND, RETURN STILL USING N LEFT INTO & ALONG ALEX&ER AVE, TURN RIGHT INTO & ALONG JELLICOE / TEDDER GHT INTO & ALONG BOBBY LOCK, TURN RIGHT ONTO LINKS RD, TURN LEFT INTO & DT ST, PROCEED INTO & ALONG WARTSKI DR PICK UP & MORP OFF NEXT TO ERASMUS ST, TURN LEFT INTO & ALONG UPL&S RD TURN LEFT INTO & ALONG MARINE LONG R620 TURN RIGHT ONTO RIO2, TURN LEFT INTO & ALONG BALEY ST PICK UP & PSTONE / HIBISCUS HOSPITAL, UGU WATER SUPPLY - TURN RIGHT INTO & ALONG LEFT INTO & ALONG DENNIS SHEPSTONE ST - PICK UP & DROP OFF OPPOSITE PORT ICHOOL RETURN TO DENNIS SHEPSTONE TAX, TAXK.

		transport		GAZETTE	
2		Department:		•	
24		Transport		LGKZNG47-2023-FEB	
	AND AND A SAME	Province of KwaZulu-Natal		REGION: ALL	
1)	Application Nur	nber: APP0150862	2)	Gazette Number: LGKZNG47-2023-FEB	
3)	Applicant: MS C ID NO. 63082655		4)	Applicant Address: MTWALUME COMBINED SCHOOL	
		DLOQOLO TAXI ASSOCIATION		PRIVATE BAG 533 UMZINTO	
5)	Existing Licence ID NO. NOT APP	e Holder: NOT APPLICABLE PLICABLE	6)	4200 Existing Licence Holder Address: NOT APPLICABLE	
7)	Type of applicat	tion: NEW OPERATING LICENCE	8)	Operating Licence Number: NOTAVAILABLE	
9)	Vehicle Type: M		10)	1 X 15 (SEATED) + 0 (STANDING)	
11)	Region: UGU-O				
12.1		0056319 - UMZINTO TO QOLOQOLO			
		ED TAXI RANK LOAD AND PROCEED WITH P197 A	ND PROCEED WITH	P75 TO QOLOQOLO LOCATION.	
12.2		0056323 - PORT SHEPSTONE TO QOLOQOLO			
12.3		ED TAXI RANK LOAD AND PROCEED WITH R102 P 0056333 - NOMOYI TO UMZINTO	ROCEED SPOFU R	DAD TO LELLAS DRIFT 5 TO QOLOQOLO LOCATION.	
12.5					
12.4	_	20 TAXI RANK LOAD AND PROCEED WITH 0955 TO 2056318 - EMADUNGENI TO DURBAN.	O LELLOS DRIFT 5	PROCEED WITH D955 TO HELLOS TO UMZINTO TAXI RANK.	
				TH ROAD P75 PICK UP PROCEED WITH ROAD P197 VIA UMZINTO	
	TAXI RANK DRO	P OFF ONLY PROCEED WITH P22 PROCEED WITH	H P23 ROAD VIA SC	OTBURGH DROP OFF ONLY PROCEED WITH N2 FREEWAY VIA D WITH M35 DROP OFF ONLY PROCEED WITH PROSPECTON ROAD	
				RBAN RANK DROP OFF AND LOAD BACK TO EMADUNGENI.	
12.5	2206LS2206LS00	0056320 - DURBAN TO QOLOQOLO.			
	FROM APPROVE TAXI RANK LOAD AND PROCEED WITH M4 PROCEED WITH N2 SOUTH AND PROCEED WITH P197 TO P75 AND QOLOQOLO GET TO LOCATION.				
12.6	2206LS2206LS00	0056322 - TURTON TO QOLOQOLO.			
40.7	FROM APPROVED TAXI RANK LOAD AND PROCEED TO SPOFU ROAD PROCEED WITH LELLOS DRIFT 5 TO QOLOQOLO LOCATION.				
12.7	2206LS2206LS00056324 - DURBAN TO NOMOYI FROM APPROVED TAXI RANK LOAD AN PROCEED N2 SOUTH AND PROCEED WITH M4 PROCEED N2 SOUTH AND PROCEED WITH P197 TO P75 AND				
		ED TAXTRANK LOAD AN PROCEED N2 SOUTH AND I LELLOS DRIFT 5 TO D955 TO NOMOYI LOCATION		14 PROCEED N2 SOUTH AND PROCEED WITH P197 TO P75 AND	
12.8	2206LS2206LS00	0056325 - DURBAN TO EMADUNGENI			
		ED TAXI RANK LOAD AND PROCEED WITH M4 PRO I ROAD TO MADUNGENI AREA.	OCEED WITH N2 SC	UTH PROCEED WITH P197 TO P75 PROCEED WITH UMGAI ROAD	
12.9	2206LS2206LS00	0056328 - DADENI TO DURBAN			
		ED TAXI RANK LOAD AND PROCEED WITH D955 P RWICK AVENUE.	ROCEED LELLOS D	RIFT TO P75 PROCEED WITH N2 NORTH PROCEED WITH M4	
12.10	2206LS2206LS00	0056329 - HYMAN TO TURTON			
	FROM APPROVE	ED TAXI LOAD PROCEED WITH LELLOS DRIFT 5 P	ROCEEWD WITH SI	POFU ROAD TO TURTON LOCATION.	
12.11	2206LS2206LS00	0056330 - LELLOS DRIFT TO TURTON			
		ED TAXI RANK LOAD PROCEED WITH LELLOS DRI	IFT 5 TO SPOFU RO	AD PROCEED TO TURTON LOCATION.	
12.12		0056331 - LELLOS DRIFT TO DURBAN			
		ED TAXI RANK AND PROCEED EITH LELLOS DRIFT ROCEED WITH M4 TO WARWICK TAXI RANK.	T 5 PROCEED WITH	D955 BHOBHWENI LOATION PROCEED TO R102 PROCEED WITH	
12.13	2206LS2206LS00	0056332 - EMADUNGENI TO UMGOHA			
	FROM APPROVE	ED TAXI RANK LOAD AND PROCEED WITH MADU	NGENI ROAD PROC	EED WITH P75 TO P197 PROCEED TO UMHOHA TAXI RANK.	
12.14	2206LS2206SH1	0056326 - QOLOQOLO TO SCOTTBURGH			
	FROM APPROVE TAXI RANK.	ED TAXI RANK LOAD PROCEED WITH P75 PICK UF	P PROCEED WITH P	197VIA UMZINTO PROCEED WITH P22 TO P23 TO SCOTTBURGH	
12.15	2206SH2206LS1	0056327 - SCOTTBURGH TO QOLOQOLO			
	-	ED TAXI TRANK LOAD PROCEED WITH P23 TO P22	2 PROCEED WITH F	197 TO P75 TO QOLOQOLO LOACTION.	
12.16	2209WC22066V1	10055990 - QOLOQOLO TO UMZINTO.			
40.17		LO TAXI RANK PICK UP AND PROCEED WITH ROA	AD P75 JOINING UM	ZINTO TAXI RANK DIRECT AND RETURN.	
12.17					
	FROM QOLOGOLO PROCEED WITH P75 PICK AND PROCEED WITH LELLOS DRIFT 5 PICK UP AND PROCEED WITH SPOFU ROAD PICK UP AND PROCEED WITH R102 DIRECT TO PORT SHEPSTONE RANK AND LOAD BACK TO QOLOQOLO.				



Transport Province of KwaZulu-Natal

#### GAZETTE LGKZNG47-2023-FEB

**REGION: ALL** 

2209WC2206LS00055991 - QOLOQOLO TO DURBAN.
FROM QOLOQOLO TAXI RANK PICK UP AND PROCEED WITH P197 ROAD, FROM P19 TO N2 FREEWAY PROCEEDING TO DURBAN JOYNER ROAD DROP OFF ONLY PROCEED TO M35 ROAD DROP OFF ONLY PROCEED WITH PROSPECTON ROAD JOINING OLD MAIN ROAD ISIPINGO JOINING M35 DROP OFF ONLY PROCEED TO R102 DROP OFF ONLY PROCEED WITH HIMALAYA ROAD DROP OFF ONLY PROCEED TO M4 FREEWAY TO DURBAN RANK IN WARWICK AVENUE AND RETURN USING M4 FREEWAY BACK TO N2 DIRECT AND RETURN TO KWA QOLOQOLO.
2209WC2206LS00055995 - NOMOYI TO DURBAN
FROM NOMOYI /SNAGQU PICK UP AND PROCEED WITH D955 ROAD PICK UP PROCEED WITH LELLOS DRIFT 5 PICK UP A PROCEED WITH ROAD P75 PICK UP AND PROCEED WITH ROAD P197 INTO UMZINTO TAXI RANK, DROP OFF ONLY WITH ROAD P22 JOIN P23 ROAD INTO SCOTTBURGH TAXI RANK DROP OFF ONLY PROCEED WITH N2 FREEWAY INTO ISIPINGO DROP OFF ONLY, PROCEED WITH JOYNER ROADE DROP OFF ONLY PROCEED WITH M35 DROP OFF ONLY. CROSS PROSPECTON ROAD WITH RANA ROAD DROP OFF ONLY PROCEED WITH M35 DROP OFF ONLY CROSS PROSPECTON ROAD WITH RANA ROAD DROP OFF ONLY PROCEED.
2209WC2209WC00055992 - QOLOQOLO TO TURTON
FROM QOLOQOLO PROCEED WITH P75 PICK UP AND PROCEED WITH LELLOS DRIFT 5 PICK UP PROCEED WITH SPOFU ROAD PICK UP AND PROCEED TO TURTON RANK AND LOAD BACK TO QOLOQOLO.

	transport Department: Transport Province of KwaZulu-Natal		GAZETTE LGKZNG47-2023-FEB REGION: ALL		
1)	Application Number: APP0150861	2)	Gazette Number: LGKZNG47-2023-FEB		
3)	Applicant: NP MCHUNU ID NO. 8603310271088 Association: NOT AVAILABLE	4)	Applicant Address: 38H108 OSIZWENI 2952		
5)	Existing Licence Holder: NOT APPLICABLE ID NO. NOT APPLICABLE	6)	Existing Licence Holder Address: NOT APPLICABLE		
7)	Type of application: NEW OPERATING LICENCE	8)	Operating Licence Number: NOTAVAILABLE		
9)	Vehicle Type: OTHER	10)	1 X 6 (SEATED) + 0 (STANDING)		
11)	Region: AMAJUBA				
12.1	KZPRERC2903262 - SCHOLARS AND THEIR PERSONAL EFFECTS: NO.38H108 FLATHELA, OSIZWENI TOWNSHIP TO UMZILA PRIMARY SCHOOL STARTING POINT HOUSE NO.38H108 FLATHELA, OSIZWENI TOWNSHIP WITH ONE CHILD, DRIVE STRAIGHT TURN RIGHT DRIVE STRAIGHT TURN LEFT TO HOUSE NO.41H55 FLATHELA, OSIZWENI TOWNSHIP PICK UP THREE CHILDREN, DRIVE STRAIGHT TURN LEFT DRIVE STRAIGHT TURN LEFT TO HOUSE NO.39H68 FLATHELA, OSIZWENI TOWNSHIP PICK UP THREE CHILDREN, DRIVE STRAIGHT TURN LEFT DRIVE STRAIGHT TURN LEFT TO HOUSE NO.41H65 FLATHELA, OSIZWENI TOWNSHIP PICK UP ONE CHILD, DRIVE STRAIGHT TURN LEFT TO HOUSE NO.41H63 FLATHELA OSIZWENI TOWNSHIP PICK UP ONE CHILD, DRIVE STRAIGHT REACH STOP SIGN DRIVE STRAIGHT TURN RIGHT, DRIVE STRAIGHT TURN LEFT TURN LEFT DRIVE STRAIGHT REACH A STOP SIGN, DRIVE STRAIGHT TURN RIGHT, DRIVE STRAIGHT TURN LEFT DRIVE STRAIGHT TURN LEFT TURN LEFT DRIVE STRAIGHT REACH A STOP SIGN, DRIVE STRAIGHT TURN LEFT, DRIVE STRAIGHT TURN RIGHT DRIVE STRAIGHT TURN LEFT DRIVE STRAIGHT TURN LEFT DRIVE STRAIGHT TURN RIGHT DRIVE STRAIGHT TURN RIGHT DRIVE STRAIGHT TURN RIGHT BRACH STOP SIGN, DRIVE STRAIGHT TURN LEFT DRIVE STRAIGHT TURN RIGHT DRIVE STRAIGHT TURN RIGHT DRIVE STRAIGHT TURN LEFT DRIVE BACK HOME. IN THE AFTERNOON I USE THE SAME ROUTE TO COLLECT ALL LEARNERS AND DROP THEM AT THEIR HOMES.				

		<b>transport</b> Department: Transport <b>Province of KwaZulu-Natal</b>		GAZETTE LGKZNG47-2023-FEB REGION: ALL
1)	Application Nur	nber: APP0150858	2)	Gazette Number: LGKZNG47-2023-FEB
3)	Applicant: PN M ID NO. 63080305 Association: NC	526082	4)	Applicant Address: P O BOX 954 NEWCASTLE
5)	Existing Licenc ID NO. NOT APF	e Holder: NOT APPLICABLE PLICABLE	6)	2940 <b>Existing Licence Holder Address:</b> NOT APPLICABLE
7)	Type of applicat	tion: NEW OPERATING LICENCE	8)	Operating Licence Number: NOTAVAILABLE
9)	Vehicle Type: M	IINIBUS	10)	1 X 15 (SEATED) + 0 (STANDING)
11)	Region: AMAJU	BA		
12.1	HOUSE NO.C102 STARTING POIN STIAIGHT TURN STRAIGHT TO H NO.C234 OSIZW UP ONE CHILD, STRAIGHT DF DRIVE STRAIGH (OSIZWENI TOW OSIZWENI TOW STRAIGHT REAC STRAIGHT REAC	RIGHT DRIVE STRAIGHT TO HOUSE NO.6544 OSIZM OUSE NO.8154 OSIIWENI TOWNSHIP PICK UP ONE C ENI TOWNSHIP PICK UP ONE CHILD, DRIVE STRAIG DRIVE STRAIGHT TURN RIGHT DRIVE STRAIGHT TO VLEFT DRIVE STRAIGHT TURN LEFT DRIVE STRAIG NUE STRAIGHT TO HOUSE NO.2099 FLATHELA (OSIZ TO HOUSE NO.3200 MANZANA (OSIZWENI TOWNS (NSHIP) PICK UP ONE CHILD, DRIVE STRAIGHT TURI NSHIP) PICK UP ONE CHILD, DRIVE STRAIGHT PA CH A ROAD CIRCLE TURN LEFT DRIVE STRAIGHT PA CH STORD SIGN, DRIVE STRAIGHT REACH A ROBORT	IGHT TO HOUSE IN WENI TOWNSHIP F CHILD, DO A U-TU IHT TURN RIGHT D) HOUSE NO.32H7 IHT TO HOUSE NO ZWENI TOWNSHIF SHIP) PICK UP TW N RIGHT DRIVE S PASS ETHEKU MA ASS SPAR STORE T TURN LEFT DRIV	NO.C7072 OSIZWENI TOWNSHIP PICK UP ONE CHILD, DRIVE PICK UP THREE CHILDREN, DRIVE STRAIGHT TURN LEFT DRIVE IRN DRIVE STRAIGHT TURN LEFT DRIVE STRAIGHT TO HOUSE DRIVE STRAIGHT TO HOUSE NO.C400 OSIZWENI TOWNSHIP PICK 7 MANZANA (OSIZWENI TOWNSHIP) PICK UP ONE CHILD, DRIVE 20028 OSIZWENI TOWNSHIP PICK UP ONE CHILD, DRIVE STRAIGHT P) PICK UP ONE CHILD, DO A U-TURN DRIVE STRAIGHT TURN LEFT 10 CHILDREN, DRIVE STRAIGHT TO HOUSE NO.1254 JAKALAS 1TRAIGHT TURN LEFT DRIVE STRAIGHT TO HOUSE NO.786 LL, DRIVE STRAIGHT REACH 9 MILE ROBORT TURN LEFT, DRIVE 21 MADADENI TOWNSHIP PICK STRAIGHT TURN LEFT, DRIVE 22 MADADENI TOWNSHIP PICK UP ONE CHILD DRIVE STRAIGHT 24 MADADENI TORN LEFT DRIVE STRAIGHT TURN LEFT DRIVE 25 STRAIGHT TURN LEFT DRIVE STRAIGHT TURN LEFT DRIVE 25 STRAIGHT TURN LEFT DRIVE STRAIGHT TURN DRIVE THEN DRIVE 26 WNSHIP DROP ALL CHILDREN, DO A U-TURN DRIVE THEN DRIVE

BACK HOME. IN THE AFTERNOON I USE THE SAME ROUTE TO PICK UP ALL LEARNERS AND DROP THEM AT THEIR HOMES.

		transport		GAZETTE	
2		Department:			
		Transport			
	AMARKANE MAN	Province of KwaZulu-Natal		REGION: ALL	
1)	Application Nun	nber: APP0150863	2)	Gazette Number: LGKZNG47-2023-FEB	
	Applicant: EM G ID NO. 79090553		4)	Applicant Address: WARD 11	
		DLOQOLO TAXI ASSOCIATION		QOLOQOLO TRIBAL AUTHORITY	
				MAGWAZA AREA UMZINTO	
5)	Existing Licence	Holder: NOT APPLICABLE	6)	4200 Existing Licence Holder Address:	
	ID NO. NOT APP		6)	NOT APPLICABLE	
1		ion: NEW OPERATING LICENCE	8)	Operating Licence Number: NOTAVAILABLE	
	Vehicle Type: M Region: UGU-O		10)	1 X 15 (SEATED) + 0 (STANDING)	
11)		056319 - UMZINTO TO QOLOQOLO			
12.1					
12.2	-	D TAXI RANK LOAD AND PROCEED WITH P197 A	IND PROCEED WITH	P75 TO QUEUQUEU LUCATION.	
				DAD TO LELLAS DRIFT 5 TO QOLOQOLO LOCATION.	
12.3		056333 - NOMOYI TO UMZINTO			
	FROM APPROVE	D TAXI RANK LOAD AND PROCEED WITH D955 T	O LELLOS DRIFT 5	PROCEED WITH D955 TO HELLOS TO UMZINTO TAXI RANK.	
12.4	2206LS2206LS00	056318 - EMADUNGENI TO DURBAN.			
				H ROAD P75 PICK UP PROCEED WITH ROAD P197 VIA UMZINTO	
	ISIPINGO THROU	JGH JOYNER ROAD PROCEED WITH M35 DROP (	OFF ONLY PROCEE	OTBURGH DROP OFF ONLY PROCEED WITH N2 FREEWAY VIA D WITH M35 DROP OFF ONLY PROCEED WITH PROSPECTON ROAD BAN RANK DROP OFF AND LOAD BACK TO EMADUNGENI.	
12.5	2206LS2206LS00	056320 - DURBAN TO QOLOQOLO.			
	FROM APPROVE TAXI RANK LOAD AND PROCEED WITH M4 PROCEED WITH N2 SOUTH AND PROCEED WITH P197 TO P75 AND QOLOQOLO GET TO LOCATION.				
12.6	2206LS2206LS00	1056322 - TURTON TO QOLOQOLO.			
10.7		D TAXI RANK LOAD AND PROCEED TO SPOFU R	ROAD PROCEED WIT	H LELLOS DRIFT 5 TO QOLOQOLO LOCATION.	
12.7	2206LS2206LS00056324 - DURBAN TO NOMOYI				
		ED TAXI RANK LOAD AN PROCEED N2 SOUTH AN LELLOS DRIFT 5 TO D955 TO NOMOYI LOCATION		14 PROCEED N2 SOUTH AND PROCEED WITH P197 TO P75 AND	
12.8	2206LS2206LS00	056325 - DURBAN TO EMADUNGENI			
		ED TAXI RANK LOAD AND PROCEED WITH M4 PR ROAD TO MADUNGENI AREA.	OCEED WITH N2 SC	UTH PROCEED WITH P197 TO P75 PROCEED WITH UMGAI ROAD	
12.9	2206LS2206LS00	056328 - DADENI TO DURBAN			
	FROM APPROVE DURBAN TO WA		PROCEED LELLOS D	RIFT TO P75 PROCEED WITH N2 NORTH PROCEED WITH M4	
12.10	2206LS2206LS00	056329 - HYMAN TO TURTON			
		D TAXI LOAD PROCEED WITH LELLOS DRIFT 5 F	PROCEEWD WITH SP	POFU ROAD TO TURTON LOCATION.	
12.11		056330 - LELLOS DRIFT TO TURTON			
12.12		D TAXI RANK LOAD PROCEED WITH LELLOS DR 1056331 - LELLOS DRIFT TO DURBAN	IFT 5 TO SPOFU RO	AD PROCEED TO TURTON LOCATION.	
12.12				D955 BHOBHWENI LOATION PROCEED TO R102 PROCEED WITH	
	N2 FREEWAY PF	ROCEED WITH M4 TO WARWICK TAXI RANK.	1 5 PROCEED WITH	D935 BROBRIVENI LOATION PROCEED TO RT02 PROCEED WITH	
12.13	2206LS2206LS00056332 - EMADUNGENI TO UMGOHA				
12.14	FROM APPROVED TAXI RANK LOAD AND PROCEED WITH MADUNGENI ROAD PROCEED WITH P75 TO P197 PROCEED TO UMHOHA TAXI RANK. 2206LS2206SH10056326 - QOLOQOLO TO SCOTTBURGH				
12.14			P PROCEED WITH P	197VIA UMZINTO PROCEED WITH P22 TO P23 TO SCOTTBURGH	
12.15		0056327 - SCOTTBURGH TO QOLOQOLO			
	FROM APPROVE	D TAXI TRANK LOAD PROCEED WITH P23 TO P2	2 PROCEED WITH F	197 TO P75 TO QOLOQOLO LOACTION.	
12.16	2209WC22066V1	0055990 - QOLOQOLO TO UMZINTO.			
	FROM QOLOQO	O TAXI RANK PICK UP AND PROCEED WITH ROA	AD P75 JOINING UM	ZINTO TAXI RANK DIRECT AND RETURN.	
12.17	2209WC22067A1	0055993 - QOLOQOLO TO PORT SHEPSTONE			
	FROM QOLOQOLO PROCEED WITH P75 PICK AND PROCEED WITH LELLOS DRIFT 5 PICK UP AND PROCEED WITH SPOFU ROAD PICK UP AND PROCEED WITH R102 DIRECT TO PORT SHEPSTONE RANK AND LOAD BACK TO QOLOQOLO.				



Transport Province of KwaZulu-Natal

#### GAZETTE LGKZNG47-2023-FEB

**REGION: ALL** 

2209WC2206LS00055991 - QOLOQOLO TO DURBAN.
FROM QOLOQOLO TAXI RANK PICK UP AND PROCEED WITH P197 ROAD, FROM P19 TO N2 FREEWAY PROCEEDING TO DURBAN JOYNER ROAD DROP OFF ONLY PROCEED TO M35 ROAD DROP OFF ONLY PROCEED WITH PROSPECTON ROAD JOINING OLD MAIN ROAD ISIPINGO JOINING M35 DROP OFF ONLY PROCEED TO R102 DROP OFF ONLY PROCEED WITH HIMALAYA ROAD DROP OFF ONLY PROCEED TO M4 FREEWAY TO DURBAN RANK IN WARWICK AVENUE AND RETURN USING M4 FREEWAY BACK TO N2 DIRECT AND RETURN TO KWA QOLOQOLO.
2209WC2206LS00055995 - NOMOYI TO DURBAN
FROM NOMOYI /SNAGQU PICK UP AND PROCEED WITH D955 ROAD PICK UP PROCEED WITH LELLOS DRIFT 5 PICK UP A PROCEED WITH ROAD P75 PICK UP AND PROCEED WITH ROAD P197 INTO UMZINTO TAXI RANK, DROP OFF ONLY WITH ROAD P22 JOIN P23 ROAD INTO SCOTTBURGH TAXI RANK DROP OFF ONLY PROCEED WITH N2 FREEWAY INTO ISIPINGO DROP OFF ONLY, PROCEED WITH JOYNER ROADE DROP OFF ONLY PROCEED WITH M35 DROP OFF ONLY. CROSS PROSPECTON ROAD WITH RANA ROAD DROP OFF ONLY PROCEED WITH M35 DROP OFF ONLY CROSS PROSPECTON ROAD WITH RANA ROAD DROP OFF ONLY PROCEED.
2209WC2209WC00055992 - QOLOQOLO TO TURTON
FROM QOLOQOLO PROCEED WITH P75 PICK UP AND PROCEED WITH LELLOS DRIFT 5 PICK UP PROCEED WITH SPOFU ROAD PICK UP AND PROCEED TO TURTON RANK AND LOAD BACK TO QOLOQOLO.

		transport		CAZETTE	
25		transport Department:		GAZETTE	
1		Transport		LGKZNG47-2023-FEB	
	ANNUAL AND	Province of KwaZulu-Natal		REGION: ALL	
1)	Application Nun	nber: APP0150865	2)	Gazette Number: LGKZNG47-2023-FEB	
	Applicant: S JIB ID NO. 85110255		4)	Applicant Address: QOLOQOLO TRIBAL AUTHORITY	
		DLOQOLO TAXI ASSOCIATION		MAGWAZA AREA	
				WARD 11 UMZINTO	
5)	Existing Licence	e Holder: NOT APPLICABLE	6)	4200 Existing Licence Holder Address:	
	ID NO. NOT APP		0)	NOT APPLICABLE	
	<b>T</b>				
1	Vehicle Type: M	ion: NEW OPERATING LICENCE	8) 10)	Operating Licence Number: NOTAVAILABLE 1 X 15 (SEATED) + 0 (STANDING)	
	Region: UGU-O		10)		
12.1	22066V2206LS10	056319 - UMZINTO TO QOLOQOLO			
	FROM APPROVE	ED TAXI RANK LOAD AND PROCEED WITH P197 AND PROCE	ED WITH	P75 TO QOLOQOLO LOCATION.	
12.2	22067A2206LS10	056323 - PORT SHEPSTONE TO QOLOQOLO			
		ED TAXI RANK LOAD AND PROCEED WITH R102 PROCEED S	SPOFU R	DAD TO LELLAS DRIFT 5 TO QOLOQOLO LOCATION.	
12.3		1056333 - NOMOYI TO UMZINTO			
12.4		D TAXI RANK LOAD AND PROCEED WITH D955 TO LELLOS	DRIFT 5	PROCEED WITH D955 TO HELLOS TO UMZINTO TAXI RANK.	
12.4				TH ROAD P75 PICK UP PROCEED WITH ROAD P197 VIA UMZINTO	
	TAXI RANK DRO	P OFF ONLY PROCEED WITH P22 PROCEED WITH P23 ROAI	D VIA SC	OTBURGH DROP OFF ONLY PROCEED WITH N2 FREEWAY VIA D WITH M35 DROP OFF ONLY PROCEED WITH PROSPECTON ROAD	
	BACK TO N2 FRE	EEWAY PROCEED WITH M4 FREEWAY TO WARWICK AVENU			
12.5		1056320 - DURBAN TO QOLOQOLO.			
	FROM APPROVE LOCATION.	TAXI RANK LOAD AND PROCEED WITH M4 PROCEED WITH	1 N2 SOU	TH AND PROCEED WITH P197 TO P75 AND QOLOQOLO GET TO	
12.6	2206LS2206LS00056322 - TURTON TO QOLOQOLO.				
	FROM APPROVED TAXI RANK LOAD AND PROCEED TO SPOFU ROAD PROCEED WITH LELLOS DRIFT 5 TO QOLOQOLO LOCATION.				
12.7	2206LS2206LS00056324 - DURBAN TO NOMOYI				
	FROM APPROVED TAXI RANK LOAD AN PROCEED N2 SOUTH AND PROCEED WITH M4 PROCEED N2 SOUTH AND PROCEED WITH P197 TO P75 AND PROCEED WITH LELLOS DRIFT 5 TO D955 TO NOMOYI LOCATION.				
12.8	2206LS2206LS00056325 - DURBAN TO EMADUNGENI				
	FROM APPROVED TAXI RANK LOAD AND PROCEED WITH M4 PROCEED WITH N2 SOUTH PROCEED WITH P197 TO P75 PROCEED WITH UMGAI ROAD TO MADUNGENI AREA.				
12.9	2206LS2206LS00	056328 - DADENI TO DURBAN			
	FROM APPROVE DURBAN TO WA		ELLOS D	RIFT TO P75 PROCEED WITH N2 NORTH PROCEED WITH M4	
12.10		1056329 - HYMAN TO TURTON			
	FROM APPROVE	ED TAXI LOAD PROCEED WITH LELLOS DRIFT 5 PROCEEWD	WITH SI	POFU ROAD TO TURTON LOCATION.	
12.11	2206LS2206LS00	056330 - LELLOS DRIFT TO TURTON			
		D TAXI RANK LOAD PROCEED WITH LELLOS DRIFT 5 TO SP	POFU RO	AD PROCEED TO TURTON LOCATION.	
12.12		1056331 - LELLOS DRIFT TO DURBAN			
		ED TAXI RANK AND PROCEED EITH LELLOS DRIFT 5 PROCE ROCEED WITH M4 TO WARWICK TAXI RANK.	ED WITH	D955 BHOBHWENI LOATION PROCEED TO R102 PROCEED WITH	
12.13	2206LS2206LS00056332 - EMADUNGENI TO UMGOHA				
		ED TAXI RANK LOAD AND PROCEED WITH MADUNGENI ROA	D PROC	EED WITH P75 TO P197 PROCEED TO UMHOHA TAXI RANK.	
12.14					
	TAXI RANK.	D TAXI RANK LOAD PROCEED WITH P75 PICK UP PROCEEL	JWITHP	197VIA UMZINTO PROCEED WITH P22 TO P23 TO SCOTTBURGH	
12.15	2206SH2206LS10	0056327 - SCOTTBURGH TO QOLOQOLO			
10.10		ED TAXI TRANK LOAD PROCEED WITH P23 TO P22 PROCEED	D WITH F	197 TO P75 TO QOLOQOLO LOACTION.	
12.16					
12.17		LO TAXI RANK PICK UP AND PROCEED WITH ROAD P75 JOII 0055993 - QOLOQOLO TO PORT SHEPSTONE	INING UM	ZINTO TAXI HANK DIRECT AND HETURN.	
		LO PROCEED WITH P75 PICK AND PROCEED WITH LELLOS	DRIFT 5	PICK UP AND PROCEED WITH SPOFU ROAD PICK UP AND	
	PROCEED WITH R102 DIRECT TO PORT SHEPSTONE RANK AND LOAD BACK TO QOLOQOLO.				



Transport Province of KwaZulu-Natal

#### GAZETTE LGKZNG47-2023-FEB

**REGION: ALL** 

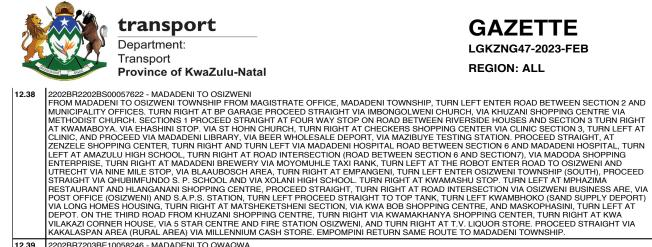
12.18	2209WC2206LS00055991 - QOLOQOLO TO DURBAN.
	FROM QOLOQOLO TAXI RANK PICK UP AND PROCEED WITH P197 ROAD, FROM P19 TO N2 FREEWAY PROCEEDING TO DURBAN JOYNER ROAD DROP OFF ONLY PROCEED TO M35 ROAD DROP OFF ONLY PROCEED WITH PROSPECTON ROAD JOINING OLD MAIN ROAD ISIPINGO JOINING M35 DROP OFF ONLY PROCEED TO R102 DROP OFF ONLY PROCEED WITH HIMALAYA ROAD DROP OFF ONLY PROCEED TO M4 FREEWAY TO DURBAN RANK IN WARWICK AVENUE AND RETURN USING M4 FREEWAY BACK TO N2 DIRECT AND RETURN TO KWA QOLOQOLO.
12.19	2209WC2206LS00055995 - NOMOYI TO DURBAN
	FROM NOMOYI /SNAGQU PICK UP AND PROCEED WITH D955 ROAD PICK UP PROCEED WITH LELLOS DRIFT 5 PICK UP A PROCEED WITH ROAD P75 PICK UP AND PROCEED WITH ROAD P197 INTO UMZINTO TAXI RANK, DROP OFF ONLY WITH ROAD P22 JOIN P23 ROAD INTO SCOTTBURGH TAXI RANK DROP OFF ONLY PROCEED WITH N2 FREEWAY INTO ISIPINGO DROP OFF ONLY, PROCEED WITH JOYNER ROADE DROP OFF ONLY PROCEED WITH M35 DROP OFF ONLY. CROSS PROSPECTON ROAD WITH RANA ROAD DROP OFF ONLY PROCEED WITH M35 DROP OFF ONLY CROSS PROSPECTON ROAD WITH RANA ROAD DROP OFF ONLY PROCEED.
12.20	2209WC2209WC00055992 - QOLOQOLO TO TURTON
	FROM QOLOQOLO PROCEED WITH P75 PICK UP AND PROCEED WITH LELLOS DRIFT 5 PICK UP PROCEED WITH SPOFU ROAD PICK UP AND PROCEED TO TURTON RANK AND LOAD BACK TO QOLOQOLO.

		transport			<i>(</i>	
2		transport Department:			-	GAZETTE GKZNG47-2023-FEB
4		Transport Province of KwaZulu-	Natal			EGION: ALL
1)	Application Nur	nber: APP0150870		2)	Gazette Number: LO	GKZNG47-2023-FEB
3)	Applicant: GM k ID NO. 65020602 Association: MA		SOCIATION	4)	Applicant Address: HOUSE NO.8558 SECTION 5 2951	
	Existing Licence ID NO. NOT APP	e Holder: NOT APPLICABLE PLICABLE		6)	Existing Licence Ho NOT APPLICABLE	older Address:
7)	Type of applicat	tion: NEW OPERATING LICE	NCE	8)	Operating Licence	Number: NOTAVAILABLE
	Vehicle Type: M			10)	1 X 15 (SEATED) + (	) (STANDING)
11)	Region: AMAJU	BA 057635 - NEWCASTLE TO MOND	10			
12.1	FROM APPROVE KIRKLAND STRE INTO P483 ROAI BLOOD RIVER P	ED TAXI RANK IN NEWCASTLE P EET, TURN RIGHT AT ALLEN STF D VIA OSIZWENI TO UTRECHT, T	ROCEED STRAIGHT ACRO REET PROCEED STRAIGHT, TURN RIGHT AT UTRECHT F 33 ROAD ENTER P54 ROAD	VIA ARBC ROAD INTE TO NQUT	OR PARK SUBURB. TURN ERSECTION ENTER ROA HU, TURN LEFT AT KWA	RTREKKER STREET, TURN LEFT AT N LEFT ENTER N11 ROAD, TURN RIGHT JD R34 ROAD. PROCEED STRAIGHT AT GRACE SHOPPING CENTRE PROCEED D NEWCASTLE.
12.2	FROM NEWCAS ACROSS TERMI PROCEED STRA TURN LEFT AT (	NUS STREET, INTO VOORTREKH NGHT VIA ARBOR PARK SUBURE	ADÉNI SECTION 6 TO VRYI KER STREET, TURN LEFT A 3S, TURN LEFT ENTER N11 DINT) SECTION 6 RETURN 1	T KIRKLAN ROAD PR THE SAME	ND STREET, TURN RIGH OCEED STRAIGHT, TUR ROAD TO CAVERN ROE	NK IN NEWCASTLE PROCEED STRAIGHT IT AT ALLAN STREET (MAIN STREET) IN RIGHT INTO P483 PROCEED STRAIGHT SOT, TURN LEFT AT ROBOT, ENTER P483 DCEED.
12.3		0057656 - NEWCASTLE TO FRAN				
	AND TURN LEFT		R103 AND TURN LEFT TO I	R34 ENTER	R WITH BACK STREET F	ET AND TURN LEFT TO 31 ALLEN STREET RANKFORT WITH RIGHT AND TURN RIGHT UTE.
12.4	FROM NEWCAS		TREKKER STREET TURN L			RN LEFT TO 31 ALLEN STREET AND TURN S STREET TO APPROVED VREDE TAXI
12.5	FROM NEWCAS		ER STREET TURN LEFT TO			31 ALLEN STREET AND TURN LEFT TO RETURN USING THE SAME ROUTE.
12.6	2100F58100MX1	0057650 - NEWCASTLE TO WITB	ANK			
	ENTER VOLKRU R39 TO MARGE CLER STREET T VOLKTREKER S	ST WITH LAINGSNEK STREET T ZON ENTER WITH R39 TURN RIG URN LEFT WITH R545 TURN LEF TREET TURN LEFT TO EADIE ST	O AMESFOORT N11 ENTEF BHT TO R17 TURN LEFT TO FT TO PROVINCIAL ROAD T REET IN WITBANK TO APP	R39 TO BI	HEOING STREET TURN ETHAL ENTER WITH R54 IK ENTER WITH PROVIN	
12.7	FROM NEWCAS STRAIGHT. TUR STRAIGHT TO C PROCEED STRA	N LEFT AT KIRKLAND STREET, 1 HARLESTOWN ENTER LANGS N	JS STREET, TURN RIGHT A FURN LEFT INTO ALLEN ST IEL STREET AT VOLKRUST HIP PROCEED ALONG R543	REET PRC PROCEED ENTER V	OCEED STRAIGHT, TURN D STRAIGHT, TURN RIGH AN REBECK STREET AT	LEFT INTO ALLEN STREET PROCEED I LEFT NEAR RTI OFFICE ROAD PROCEED IT AT DE KOCK STREET INTO R543, WAKKERSTROOM, TURN LEFT AT KRUGER DORP (MABLOLA)
12.8	2100F58201I410	057649 - NEWCASTLE TO PIET R	ETIET			
	AND TURN LEFT AMABOLA ENTE	VOLKRUST ROAD N11 ROAD TO	O VOLKRUST WITH LAINGS NTER WITH KRUGER STRE	SNEK STRE	EET AND TURN RIGHT T JRN WITH WEST END S	ET AND TURN LEFT TO 31 ALLEN STREET O ROAD R543 TO WAKKERSTROOM TO TREET AND TURN LEFT WITH BRAND 'URN USING THE SAME ROUTE.
12.9	FROM NEWCAS ENTER TO VOLM TO MARGEZON SCHWEPING ST	RUST WITH LAINGSNEK TO AM ENTER WITH R39 TURN RIGHT	REKKER STREET AND TUR EEFOORT N11 ENTER WITI TO R17, TURN RIGHT TO R	H SCHEPIN 39 TO BET	NG STREET, TURN LEFT THAL TURN LEFT N17 EF	ET AND TURN LEFT TO 31 ALLEN STREET TO SYBRANDS VAN NIE KERK STREET R39 IMELO ROAD ENTER TO BETHAL APPROVED TAXI RANK TO BETHAL AND
12.10	2100F582026010	057648 - NEWCASTLE TO ERME	LO			
	AND TURN LEFT ERMELO WITH H APPROVED ERM	TO JOIN N11 ROAD TO VOLKRU KIRK STREET AND TURN RIGHT MELO TAXI RANK AND RETURN U	JST ENTER TO VOLKRUST TO JOUBERT STREET AND JSING THE SAME ROUTE.	WITH LAIN	IGSNEK STREET AREMI	ET AND TURN LEFT TO 31 ALLEN STREET ESFORT ENTER WITH N11 ROAD TO ND TURN RIGHT TO NAUDE STREET TO
12.11	FROM NEWCAS	OAD VOLKRUST ENTER TO VOLK	REKER STREET, TURN LEI KRUST WITH LAINGNEK STI	REET, TUF	RN LEFT TO SAREL CILL	D TURN LEFT TO 31 ALLEN STREET, TURN IERS STREET AND TURN RIGHT INTO NEK STREET RETURNING USING THE SAME
12.12	2100F58203DW1	0057647 - NEWCASTLE TO SECU	UNDA			
	TURN LEFT TO A RIGHT TO DANF TO BOUMANN S	JOIN N11 ROAD TO VOLKRUST E IENAAR STREET ROAD R23 ENT	ENTER TO VOLKRUST WITH FER TO STANDERTON WITH O ROAD R546 AND TURN R	I LAINGSN H BOTHA S IGHT TO A	EK STREET AND TURN STREET AND TURN RIGH LUTHULI STREET AND	ND TURN LEFT TO 31 ALLEN STREET AND LEFT TO JOUBERT STREET AND TURN IT TO LOMBATH STREET AND TURN LEFT TURN LEFT TO SEOKODIBENG ENTER TO THE SAME ROUTE.

		transport	GAZETTE
200		Department:	
		Transport	
	AND AND	Province of KwaZulu-Natal	REGION: ALL
12.13	2100F58207B610	0057659 - NEWCASTLE TO AMERSFOORT	
		OLKRUST ENTER VOLKRUST WITH LAINGSNEK ST	IN LEFT WITH 34 KIRKLAND STREET AND TURN LEFT TO 31 ALLEN STREET AND JOIN REET N11 AMERSFOORT ENTER WITH SCHEDING STREET INTO APPROVED TAXI
12.14	FROM TAXI RAN STREET, PROCE TURN RIGHT IN STRAIGHT VIA A	EED STRAIGHT TURN RIGHT AT DRAKENSBURG DF TO AMETHYST ROAD PROCEED STRAIGHT TURN F	E TOWNLANDS REKKER STREET TURN LEFT INTO KIRKLAND STREET, TURN LEFT INTO ALLEN RIVE PROCEED STRAIGHT, VIA MONTE VISTA, TURN LEFT INTO AQUAMARINE DRIVE, IIGHT AT DRAKENSBURG DRIVE, TURN LEFT INTO VICTORIA ROAD PROCEED TURN RIGHT AT ROBOT INTO ALLEN STREET PICK AND DROP TO AND FROM.
12.15	FROM NEWCAS (MAIN STREET) OSIZWENI, UTR INTERSECTION PROCEED ON R	PROCEED STRAIGHT TO ARBOR PARK SUBURB TU ECHT TURN RIGHT AT UTRECHT ROAD INTERSECT ENTER R33 AND R34 PROCEED STRAIGHT TO STIL 834 TO BHEKZULU TOWNSHIP ENTER R69 ROAD TO	IMINUS STREET TURN LEFT AT KIRKLAND STREET TURN RIGHT AT ALLEN STREET JRN LEFT ENTER N11 ROAD, PROCEED STRAIGHT TURN RIGHT INTO R483 TO TION ENTER R34 ROAD PROCEED STRAIGHT TURN LEFT AT BLOODRIVER ROAD WATER BP GARAGE TURN RIGHT AT CROSS ROAD BEFORE REACHING VRYHEID D LOUWSBURG TURN LEFT AT ROAD INTERSECTION ENTER R66 ROAD TO MAGUDU, LA TAXI RANK RETURN SAME ROUTE TO NEWCASTLE.
12.16	FROM NEWCAS ALLEN STREET R621 ROAD TO 3	PROCEED STRAIGHT TO ARBOR PARK SUBURB, T	LEFT AT VOORTREKKER STREET TURN LEFT KIRKLAND STREET, TURN RIGHT INTO TURN RIGHT INTO N11 ROAD PROCEED STRAIGHT TO BALLENGICH TURN LEFT INTO IN RIGHT ENTER DANNHAUSER TOWN TURN LEFT TO DANNHAUSER APPROVED
12.17		0057663 - NEWCASTLE TO UTRECHT	
			IN LEFT TO 34 KIRKLAND STREET AND TURN LEFT TO 31 ALLEN STREET AND TURN RN LEFT TO UTRECHT INTO APPROVED TAXI RANK AND RETURN BACK USING THE
12.18	FROM NEWCAS KIRKLAND STRE STRAIGHT, TUR STRAIGHT, TUR PROCEED STRA	EET, TURN RIGHT AT ALLEN STREET PROCEED STI IN RIGHT INTO P483 VIA OSIZWENI TO UTRECHT, T IN LEFT AT BLOOD RIVER ENTER R33 ROAD AND R	RMINUS STREET INTO VOORTREKKER STREET PROCEED STRAIGHT, TURN LEFT AT RAIGHT VIA ARBOR PARK SUBURB, TURN LEFT ENTER N11 ROAD PROCEED URN RIGHT AT UTRECHT ROAD INTERSECTION ENTER R34 ROAD PROCEED 34 PROCEED STRAIGHT TO VRYHEID, TURN LEFT AT STILWATER BP GARAGE JRN RIGHT AT KRUGER STREET PROCEED STRAIGHT ENTER PAULPIETERSBURG
12.19	STRAIGHT, TUR N11 ROAD PROC ROAD PROCEEL BP GARAGE PRO	IN LEFT AT KIRKLAND STREET, TURN RIGHT AT ALI CEED STRAIGHT, TURN RIGHT INTO P483 VIA OSIZ D STRAIGHT, TURN LEFT AT BLOOD RIVER ENTER	D STRAIGHT ACROSS TERMINUS STREET INTO VOORTREKKER STREET PROCEED LEN STREET PROCEED STRAIGHT VIA ARBOR PARK SUBURB, TURN LEFT ENTER WENI TO UTRECHT, TURN RIGHT AT UTRECHT ROAD INTERSECTION ENTER R34 R33 ROAD AND R34 PROCEED STRAIGHT TO VRYHEID, TURN LEFT AT STILWATER ERSBURG TURN RIGHT AT KRUGER STREET PROCEED STRAIGHT ENTER ASTLE.
12.20	FROM NEWCAS TO JOIN ROAD I STREET ROAD I	N11 TO VOLKRUST TO ENTER VOLKRUST WITH LAI	TURN LEFT TO R34 KIRKLAND STREET AND TURN LEFT 31 ALLEN STREET AND TURN NGSNEK STREET AND TURN LEFT TO JOUBERT AND TURN RIGHT TO DANPIENAAR RN RIGHT TO VRY STREET ENTER TO APPROVED STRANDERTON TAXI RANK EXIT //E ROUTE.
12.21	2202BQ8203FF1	0189337 - NEWCASTLE TO WITBANK	
	ENTER VOLKRU		AND TURN LEFT TO 34 KIRKLAND STREET AND TURN LEFT INTO 31 ALLENSTREET I ENTER WITH SCHEOING STREET TURN LEFT TO SYBRAND VAN NIE KERK STREET EFT TO R39 TO BETHAL ENTER WITH R545.
12.22	FROM MADADE PASS MAGISTR STATION KARBO	ATE OFFICE PROCEED TO TURN RIGHT AT INGAGA	RIGHT BETWEEN SECTION 5 AND SECTION 2 TURN RIGHT TO MAJUBA COLLEGE NNE RIVER PROCEED TO MATUKUZA ROBOT PROCEED STRAIGHT TO RAILWAY RIGHT INTO ALLEN STREET TO NEWCASTLE LEFT R34 RIGHT R103 RIGHT N3 RIGHT D RETURN.
12.23	2202BR2100F50	0057611 - MADADENI TO NEWCASTLE	
	RIVERSIDE HOU SECTION 1 RAN PROCEED STRA STATION MADAI STATION MATUI LEFT ENTER RC ENTER NEWCAS	JSING AT FOUR WAY STOP PROCEED STRAIGHT V. IK PROCEED STRAIGHT, TURN LEFT AT KWAMAVUS AIGHT, TURN RIGHT EMBONGOLWENI CHURCH, VIA DENI AT ROBOT, TURN RIGHT TO INGAGANE INTEF KUSA NEW TOWNSHIP AT KEYWAY MOTORS (MATI JAD N11 AND TURN RIGHT INTO ALLEN STREET TO	G AND THE RIVERSIDE PROCEED STRAIGHT ON ROAD BETWEEN SECTION 3 AND IA METHODIST CHURCH VIA SECTION 1 CLINIC AND TAXI RANK, TURN RIGHT AT SO CORNER HOUSE PROCEED STRAIGHT, TURN LEFT AT LUTHERAN CHURCH & BP GARAGE, VIA AMAJUBA DISTRICT OFFICE IKHWEZI SECTION AND VIA SAPS (SECTION, TURN RIGHT AT THE ROBOT CROSSING INGAGANE RIVER VIA RAILWAY JKUSA) ROBOT PROCEED STRAIGHT VIA RAILWAY STATION KARBOCHEM, TURN NEWCASTLE, VIA ARBOR PARK TOWN HOUSES, PROCEED ON ALLEN STREET HIT AT VOORTREKKER STREET PROCEED STRAIGHT ACROSS TERMINUS STREET VSHIP.
	OR		
	ENGINEERING I KARDBRO TEST TURN RIGHT AT RIGHT INTO VO	NDUSTRY. PROCEED STRAIGHT VIA ENGINE GARA FING STATION, TURN RIGHT ENTER HARDWICK STF F BP GARAGE AND BRAD LOWS FURNISHERS, INTO	S ROAD VIA EMABHODINI NEWCASTLE TEXTILE INDUSTRIES AND HEAVY IGE. VIA FOUR WAY STOP PROCEED STRAIGHT, TURN RIGHT AT ROBOT VIA REET, TURN LEFT AT KINGS HOTEL INTO HARDING STREET PROCEED STRAIGHT, ALLEN STREET PROCEED STRAIGHT, TURN LEFT AT KIRKLAND STREET, TURN IS TERMINUS STREET ENTER NEWCASTLE APPROVED TAXI RANK. RETURN WITH
12.24	FROM MADADEL COLLEGE, MAG KWASBALI TAVE STRAIGHT TO B INGAGANE ROA (MATUKUSA) RC NEWCASTLE IN	ISTRATE OFFICE. OR FROM MADADENI LIBRARY, T ERN (BETWEEN 2 AND 3), TURN LEFT METHODIST ( B GARAGE, AMAJUBA DISTRICT MUNICIPALITY OF ID INTERSECTION. TURN RIGHT AT THE ROBOT CR DBOT PROCEED STRAIGHT TO RAILWAY STATION I TO ARBOR PARK TOWN HOUSES, PROCEED ON AL (ER STREET PROCEED ACROSS TERMINUS STREE	TO BEER WHOLESALE, TURN RIGHT AT ROBOT, AND PROCEED TO AMAJUBA URN RIGHT TO ROAD INTERSECTION BETWEEN SECTION 2 AND 3, TURN LEFT TO CHURCH, PROCEED TO SECTION 1 CLINIC, KHUZANI SHOPPING CENTRE, PROCEED FICE, IKHWEZI SECTION/POLICE STATION, TURN RIGHT AT ROBOT, TURN RIGHT TO OSSING INGAGANE RIVER TO MATUKUSA NEW TOWNSHIP AT KEYWAY MOTORS (ARBOCHEM. TURN LEFT ENTER ROAD N11 AND RIGHT INTO ALLEN STREET TO LEN STREET ENTER NEWCASTLE. TURN LEFT AT KIRKLAND STREET, TURN RIGHT T ENTER APPROVED NEWCASTLE TAXI RANK. RETURN WITH THE SAME ROUTE TO

		transport		GAZETTE
		Department:		LGKZNG47-2023-FEB
- 4		Transport Province of KwaZulu-Natal		REGION: ALL
12.25	FROM MADADE BHEKUKUPHIW/ TO KWASBALI T MUNICIPALITY ( ROBOT, ENTER TURN ENTER RI N11, TURN RIGH	0057613 - MADADENI (HIGH SCHOOL) T NI HIGH SCHOOL, TURN RIGHT AT EMA A RESTAURANT, LEFT AT EHASHINI ST AVERN, TURN LEFT AT METHODIST CH OFFICE, INTO IKHWEZI SECTION, TO M/ ROAD 0483 FROM UTRECHT, OSIZWED GHT ALLEN STREET AT KEYWAY MOTT IT AT ALLEN STREET TO NEWCASTLE, STREET, PROCEED ACROSS TERMINU		S SHOPRITE CENTRE, RIGHT AT CLINIC NO.7, N1, TURN LEFT AT BP GARAGE, TO AMAJUBA JT, RIGHT AT INGAGANE INTERSECTION FORS TO EMABHODI, PROTECTION SERVICE DN, KARBOCHEM OFF-RAMP TURN LEFT ENTER RKLAND STREET, TURN RIGHT AT
	ENTER N11, TUR	IT SAME AS ABOVE BUT AT KEYWAY M RN RIGHT AT ALLEN STREET TO NEWC	OTORS PROCEED STRAIGHT, TO RAILWAY STATI ASTLE, PROCEED STRAIGHT INTO ARBOR PARK RETURN SAME ROUTE TO MADADENI TOWNSHIP.	SUBURBS PROCEED ALONG TERMINUS
12.26	FROM ZENZELE FOR DEAF, TUR POLICE STATIO TOWNSHIP. AT I AT ROBOT, PRC OFFICE, VIA KHI MADADENI POL PROCEED STRA TEXTILE INDUS PROCEED TURN KHUZANI SHOPI	N LEFT CLINIC NO.5, SECTION5, VIA NT N, TURN RIGHT TO INGAGANE INTERSI KEWAY MOTORS (MATUKUSA) ROBOT OCEED. TURN LEFT AT CLINIC 3 SECTIC UZANI SHOPPING CENTER, LEFT AT BF ICE STATION ROBOT, PROCEED STRAIN NGHT, TURN AT KEWAY MOTORS INTO TRIES OFFLOAD AND LOAD ALL AROUN & LEFT AT CLINIC 3 SECTION 3 VIA KWAP PING CENTER, LEFT AT BP GARAGE VI.	TEXTILE INDUSTRY) MADADENI HOSPITAL, TURN LEFT AT THOKOZA S OBEKO L. P. SCHOOL, TURN LEFT OR RIGHT AM. ECTION, TURN RIGHT AT THE ROBOT CROSSING TURN RIGHT AT INTERSECTION BETWEEN 5 AND N 3 VIA KWASIBALI TAVERN, TURN LEFT AT MET GARAGE, VIA MAGISTRATE VIA AMAJUBA DISTR GHT TURN RIGHT INTO P483 ROAD TO MATUKUS ASIPHEPHE ROAD PROCEED STRAIGHT ENTER. ID TEXTILE INDUSTRIES OR RETURN WITH SAME ISBALI TAVERN, LEFT AT METHODIST, VIA SECTI A MAGISTRATES OFICE VIA AMAJUBA DISTRICT DR RETURN WITH SAME ROUTE TO APPROVED C	AJUBA COLLEGE, VIA MAGISTRATE OFFICE, VIA INGAGANE RIVER, VIA MATUKUSA NEW 2 TOWARDS BEER WHOLESALE, TURN LEFT HODIST, VIA SECTION I, VIA AMAJUBA DISTRICT IICT, VIA IKHWEZI SECTION, TURN RIGHT AT A NEW SETTLEMENT (PICK AND DROP) ALBERT WESSELS DRIVE TO NEWCASTLE ROUTE TO MADADENI APPROVED TAXI RANK. ON 1, VIA AMAJUBA DISTRICT OFFICE, VIA VIA IKHWEZI SECTION, RIGHT AT MADADENI
12.27	FROM BREWER TURN RIGHT AC STRAIGHT, TUR ROAD INTERSE VIA AMAJUBA TI OFFICE PROCE VIA RAILWAY ST TOWN HOUSES	ROSS ROAD MOYOMUHLE TAXI RANK, N LEFT ZENZELE SHOPPING CENTER A CTION SHORT HOMES. VIA CRIPPLE CO ECHNOLOGY CENTRE, LEFT ENTER RC ED STRAIGHT TO INGAGANE RIVER, VI FATION, KARBOCHEM, TURN LEFT ENT , PROCEED ON ALLEN STREET ENTER	TO NEWCASTLE ERN (KWAMSIMANGO), TURN LEFT AT BREWERY TURN RIGHT AT KWADLAMINI CORNER HOUSE E AT SECTION 5, PROCEED BETWEEN SECTION5 AF INTRE VIA EDUCATION (OFFICE CIRCUIT OFFICE) AD FROM OLD KZT DEPOT, BEER WHOLESALER, A MATUKUSA NEW TOWNSHIP. AT KEWAY MOTOI ER ROAD N11 AND RETURN RIGHT INTO ALLEN S NEWCASTLE, TURN LEFT AT KIRKLAND STREET, VCASTLE TAXI RANK. RETURN WITH SAME ROUT	BETWEEN HOSPITAL AND SECTION 6, PROCEED ND MADADEN HOSPITAL TURN RIGHT AT ) ROAD BETWEEN SECTION 5 OPENING VELD, VIA AMAJUBA COLLEGE, VIA MAGISTRATE RS (MATUKUSA) ROBOT PROCEED STRAIGHT STREET TO NEWCASTLE, VIA ARBOR PARK TURN RIGHT AT VOORTREKKER STREET,
12.28	FROM N SECTIC CLINIC OR RIGH MUZIKAYISE JU BREWERY VIA V CENTRE. AT RO INGAGANE ROB ROAD. VIA LIGH LEFT AT KIRKLA	IT. TURN RIGHT ENTER M SECTION, TU NIOR PRIMARY, TURN RIGHT ENTER L I/IGINIA SUPERMARKET, VIA MADADEI BOT TURN RIGHT ENTER MAIN ROAD F OT CROSS-OVER INGAGANE RIVER TU T AND TEXTILE INDUSTRIES EMABHOD	HT ENTER P SECTION ENTER ROAD FROM P1 ST RN RIGHT AT ROAD INTERSECTION VIA DEDANG SECTION STRAIGHT TURN LEFT ON ROAD BETWI VI LIGHT INDUSTRIES, VIA BINDA HARDWARE MO 4483 FROM NEWCASTLE TO OSIZWENI, BUFFALO IRN LEFT AT KEYWAY MOTORS ROBOT INTO ASII INI TO NEWCASTLE VIA PROTECTION SERVICE T EKKER STREET PROCEED ACROSS TERMINUS S	IFUNDE HIGH SCHOOL, TURN LEFT EEN SECTION 7 AND SECTION 6 TO MADADENI YYOMUHLE TAXI RANK AND COMMUNITY FLATS AND UTRECHT TO NEWCASTLE AT PHEPHE ROAD ENTER ALBERT WESSELS TURN RIGHT ALLEN STREET PROCEED TURN
12.29	2202BR2100F50 FROM R-SECTIC VIA ZENZELE SI AMAJUBA TECH SERVICE, TURN ASIPHEPHE RO ALTERNATIVE F FROM EGESINI SCHOOL, TURN SUPERMARKET AMAJUBA TECH STRAIGHT, VIA PROTECTION SI	0057618 - MADADENI TO NEWCASTLE DN TAXI RANK R826 HOUSE RIGHT, ENT 40PPING COMPLEX, VIA MADADENI HC NOLOGY CENTRE, TURN LEFT ENTER LEFT AT INGAGANE INTERSECTION R AD, PROCEED STRAIGHT ENTER ALBEI IOUTE SECTION 7 R VIA KHULAKAHLE CRÈCH LEFT AT L POST OFFICE BOX, TURN LI , VIA MADADENI HOSPITAL, TURN RIGH NOLOGY, TURN LEFT, ENTER SECTION IKHWEZI STATION, TURN RIGHT AT ASI ERVICES, TURN RIGHT, ENTER ALLEN I STREET, PROCEED ACROSS TERMINA	TER ROAD BETWEEN R-SECTION AND SECTION ( SPITAL, TURN RIGHT AT INTERSECTION, VIA CRI SECTION 2, VIA AMAJUBA COLLEGE, VIA MAGIST DBOT ROAD 483, VIA MATUKUSA NEW SETTLEME RT WESSELS ROAD, VIA EMABHODINI TEXTILE AN E, VIA MCEBOWOLWAZI PRIMARY SCHOOL, TURI FET AT HOUSE L597, TURN RIGHT AT MAZULU HIG IT AT ROAD INTERSECTION, VIA CRIPPLE CENTR I 2 ROAD, VIA AMAJUBA COLLEGE, VIA MAGISTR/ PHEPHE ROAD, ENTER ALBERT WESSELS ROAD STREET, PROCEED STRAIGHT, TURN LEFT AT KII AL STREET, ENTER NEWCASTLE APPROVED TAXI	IPPLE CENTRE AND VIA CIRCUIT OFFICE, VIA RATES OFFICES AND MADADENI POLICE INT, AT AMATUKUSA ROBOT, TURN RIGHT INTO ND LIGHT INDUSTRIES. N RIGHT AT MCEBOWOLWAZI PRIMARY GH SCHOOL, TURN LEFT AT ZENZELE IE, VIA EDUCATION CIRCUIT OFFICE, VIA ATES OFFICE AND SAPS STATION, PROCEED , VIA AMABHODINI PROCEED STRAIGHT, VIA RKLAND STREET, TURN RIGHT AT
12.30	LISTER FARM/S THEKU RIVER/B AT MKHULUKHU TURN LEFT AT L ENTERPRISE, T MATERIAL SUPP NEWCASTLE TO ALBERT WESSE RIGHT INTO ALL	UTHELEZI SHOP 1087, VIA HLONIPHAN JLU STORE, TURN RIGHT AT KUSAKUS, OKOTHWAYO BRICK BLOCKS, TURN R URN RIGHT AT MADADENI BREWERY V <sup>1</sup> LY STORE, STRAIGHT MOYOMUHLE T. O OSIZWENI UTRECHT- STRAIGHT ACR LS DRIVE OR STRAIGHT, VIA RAILWAY	IZAMOKUHLE PRIMARY, VIA FAMILY PACK STOR; I REST ON THE RIGHT, ENTER P 1 SECTION (MTN XSOMETHING XM SECTION, VIA EYAKHO COMPL IGHT AT EKHAMDUZE LIQUOR STORE L SECTION IA VIRGINIA SUPERMARKET, VIA MADADENI LIGH XXI RANK VIA COMMUNITY CENTRE. AT ROBOT T DSS INGAGANE RIVER ROBOT TO THE NEXT ROD STATION KARBOCHEM OFF-RAMP, TURN LEFT AT K HT INTO TOWN (ALLEN STREET) TURN LEFT AT K	I ÁRIAL) BUHLEBOMSHADÓ SHOP, TURN LEFT EX GO STRAIGHT VIA EKUPHAKAMENI STORE, I, VIA MADODA BUTCHERY AND CAFÉ URN RIGHT ENTER MAIN ROAD FROM 30T VIA KEYWAY MOTORS, RETURN RIGHT TO INTER N11 ABOUT 1 KILOMETER DRIVE TURN

		<b>transport</b> Department: Transport Province of KwaZulu-Natal	GAZETTE LGKZNG47-2023-FEB REGION: ALL
12.31	FROM P1 SECTI RIGHT ENGULUI LEFT AT LOKOT INTERSECTION, AT EYETHU MO' CENTRE ENTER CRIPPLE CENTF MAGISTRATES ( MATUKUSA NEV EMABHODINI PF VIA KADBRO VE PROCEED STRA TURN LEFT AT K	BENI ÖR KUSAKUSA ENTER M-SECTION 7 HWAYO BRICK & TILE SUPPLY, TURN RIG ENTER ROAD BETWEEN SECTION 7 (LO A FORS SPARES. PROCEED STRAIGHT ON F ROAD BETWEEN SECTION 5 MADADENI RE, VIA CIRCUIT OFFICE, VIA AMAJUBA TE DFFICE, VIA MADADENI POLICE STATION I V SETTLEMENT, TURN RIGHT KEYWAY RC VOCEED STRAIGHT VIA ENGINE GARAGE, HICLE TESTING ENTER HARDWICK STREF IGHT, TURN LEFT KINGS HOTEL ENTER H	HULUKHULU SUPERMARKET, TURN LEFT AT THE CORNER PROCEED STRAIGHT, TURN VIA EYAKHO SHOPPING COMPLEX PROCEED STRAIGHT VIA EKHAMDUZE STORE, TURN IT AT EKHAMDUZELIQUOR STORE ENTER L SECTION PROCEED, STRAIGHT TURN RIGHT, AT ND SECTION 6, TURN LEFT PROCEED STRAIGHT, VIA AMAZULU HIGH SCHOOL, TURN LEFT OAD BETWEEN MADADENI HOSPITAL AND SECTION 6, TURN LEFT AT ZENZELE SHOPPING OSPITAL, PROCEED STRAIGHT TURN RIGHT ENTER ROAD SECTION 5 AND OPEN VELD, VIA SHNOLOGY CENTRE PROCEED STRAIGHT TURN LEFT, VIA AMAJUBA COLLEGE, VIA 'ROCEED STRAIGHT ACROSS ROBOT, TURN RIGHT ON P483 ROAD, TO NEWCASTLE, VIA BOT ENTER ASIPHEPHE ROAD PROCEED STRAIGHT ENTER ALBERT WESSELS DRIVE, VIA PROCEED STRAIGHT ACROSS & WAY STOP TURN RIGHT AT ROBOT INTO FARADAY STREET, T, TURN OR PROCEED STRAIGHT, VIA VLAM CRESCENT TURN RIGHT AT HARDWICK STREET ARDING STREET PROCEED STRAIGHT, TURN LEFT. ALLEN STREET PROCEED STRAIGHT, TREKKER STREET PROCEED STRAIGHT TERMINUS ENTER APPROVED NEWCASTLE TAXI
12.32	FROM KWABES' AND 5), VIA WAL MAGISTRATES ( RALWAY STATI STATION/NEWC, STREET ENTER (ISCOR PTY LTD TURN RIGHT FROCEE! TURN RIGHT TO TURN LEFT ENTE ENTER NEWCAS	L TO WALL SHOP, VIA SURGERY, VIA EZI DFFICE, VIA POLICE STATION, TURN RIGH DN, VIA KARBOCHEM, TURN LEFT OR ENT ASTLE HIGH SCHOOL, TURN LEFT AT KIRI APPROVED NEWCASTLE TAXI RANK. RET I), TURN OFF. TURN LEFT AT EMATSHENI T-JUNCTION, TURN LEFT AT ROBOT BEEL D ON ROAD, VIA SECTION 5, AMAJUBA CC INGAGANE INTERSECTION. AT KEWWAY ER ROAD 11 AND TURN RIGHT INTO ALLE	IA EGESINI, RIGHT AT ROAD INTERSECTION, RIGHT AT ZENZELE T-JUNCTION (BETWEEN 4 ICWADINI, VIA MAZIBUYE TESTING STATION, LEFT OF RIGHT VIA AMAJUBA COLLEGE, VIA TAT INGAGANE INTERSECTION AND ROBOT. AT KEYWAY MOORS PROCEED STRAIGHT VIA ER N11 ROAD, TURN RIGHT AT ALLEN STREET, VIA ARBOR PARK, POLICE "LAND STREET, TURN RIGHT AT ALLEN STREET, VIA ARBOR PARK, POLICE URN WITH SAME ROUTE TO MADADENI TOWNSHIP OR FROM BESTER STOP T-DISJUNCTION MHLOPHE PROCEED STRAIGHT VIA OLD KZT DEPOT, VIA WORLD OF PRAISE CHURCH, 8 WHOLESALE, ENTER ROAD BETWEEN SECTION 2 EAST AND SECTION 5 WEST, TURN LLEGE, MAGISTRATES OFFICE AND POLICE STATION PROCEED TO INGAGANE T-JUNCTION, MOTORS (MATUKUSA) ROBOT PROCEED STRAIGHT VIA RAILWAY STATION KARBOCHEM, 9 STREET TO NEWCASTLE. VIA ARBOR PARK TOWN HOUSES, PROCEED ON ALLEN STREET URN RIGHT AT VOORTREKKER STREET PROCEED ACROSS TERMINUS STREET ENTER
12.33	FROM KWAHOFI RIVERSIDE HOU SECTION 1 RAN PROCEED STRA STATION MADAI NEW TOWNSHIF AND TURN RIGH LEFT AT KIRKLA SAME ROUTE TT TEXTILE INDUST RIGHT AT ROBO PROCEED STRA STREET,TURN F	ISING AT FOUR WAY STOP PROCEED STF K PROCEED STRAIGHT TURN LEFT AT KW IGHT TURN RIGHT AT EMBONGOLWENI C DENI AT ROBOT TURN RIGHT TO INGAGAP AT KEYWAY MOTORS (MASTUKUSA) ROI IT INTO ALLEN STREET TO NEWCASTLE, ND STREET, TURN RIGHT AT VOORTREKK O MADADENI TOWNSHIP. TURN RIGHT AT FRIES AND HEAVY ENGINEERING INDUST IT VIA KARDBRO TESTING STATION, TURN IGHT, TURN RIGHT AT BP GARAGE AND B	TO MADADENI TOWNSHIP OUSING AND THE RIVERSIDE PROCEED STRAIGHT ON ROAD BETWEEN SECTION 3 AND AIGHT VIA METHODIST CHURCH VIA SECTION 1 CLINIC AND TAXI RANK, TURN RIGHT AT AMAVUSO CORNER HOUSE PROCEED STRAIGHT TURN LEFT AT LUTHERAN CHURCH HURCH, VIA BP GARAGE VIA AMAJUBA DISTRICT OFFICE IKHWEZI SECTION AND VIA SAPS IE INTERSECTION. TURN RIGHT AT THE ROBOT CROSSING INGAGANE RIVER VIA MATUKUSA SOT PROCEED STRAIGHT VIA RAILWAY STATION KARBOCHEM, TURN LEFT ENTER ROAD N11 A ARBOR PARK TOWN HOUSES, PROCEED ON ALLEN STREET ENTER NEWCASTLE, TURN ER STREET PROCEED STRAIGHT ACROSS TERMINUS STREET TAXI RANK RETURN WITH KEYWAY MOTORS ROBOT INTO ALBERT WESSWLS ROAD VIA EMBHODINI(NEWCASLE YY), PROCEED STRAIGHT ENGEN GARAGE VIA FOUR WAY STOP PROCEED STRAIGHT, TURN RIGHT ENTER HARDWICK STREET, TURN LEFT AT KINGS HOTEL INTO HARDING STREET ADDROWS FURTHERS, INTO ALLEN STREET PROCEED STRAIGHT, TURN RIGHT ENTER HARDWICK STREET, TURN LEFT AT KIRKLANDS SED STRAIGHT ACROSS TERMINUS STREET INTO HARDING STREET ADDROWS FURTHERS, INTO ALLEN STREET PROCEED STRAIGHT, TURN RIGHT ENTER HARDWICK STREET, TURN LEFT AT KIRKLANDS SED STRAIGHT ACROSS TERMINUS STREET AND HARDING STREET ADDROWS FURTHERS, INTO ALLEN STREET PROCEED STRAIGHT, TURN LEFT AT KIRKLANDS SED STRAIGHT ACROSS TERMINUS STREET APPROVED TAXI RANK
12.34	FROM KWADAN PRIMARY SCHO VIA ISCOR HOST PROCEED STRA MASONDEZA. AI CLINIC, TURN RI SECTION 1 TAXI	OL, PROCEED ACROSS THEKU RIVIA MAS FEL (INGQAYI HOSTEL) PROCEED STRAIG IJGHT TURN LEFT SHOPRITE CHECKERS B LTERNAIVE ROUTE FROM KWAMDLALOSE GHT AT ROAD INTERSECTION PROCEED RANK VIA EKHUZANI, VIA EMBONGOLWE ICEED STRAIGHT ENTER MAGISTRATE AM	ONDEZA) TO MADADENI DAD D1335, VIA ZUKA TRUST FARM, TURN LEFT JOBSTOWN SCHOOL AND ISIKHALISEZWE S. KRAAL PROCEED STRAIGHT, ENTER SECTION MADADENI, TURN RIGHT AT ISCOR HOSTEL, TT TURN LEFT AT EMATSHENI AMHLOPHE, TURN RIGHT AT CORNER HOUSE KWAMDLALOSE NTER CHECKERS APPROVED TAXI RANK OFF-LOAD AND RETURN WITH SAME ROUTE TO CORNER HOUSE PROCEED STRAIGHT VIA CHECKERS SHOPPING CENTER, VIA SECTION 3 STRAIGHT VIA KWASIBALI TURN LEFT AT METHODIST CHURCH PROCEED STRAIGHT VIA AN, VIA BP GARAGE, VIA IKHWEZI SECTION, VIA MADADENI POLICE STATION AT THE ROBOT D WELFARE OFFICE PARKING AND LOAD / OFFLOAD. RETURN THE SAME ROUTE TO
12.35	2202BR2202BR0 FROM NEWCAS AND TURN RIGH ALTERNATIVE. FROM NEWCAS HOSPITAL NEW VILLAGE RETUR INGAGANE ROA PROCEED STRA WITH SAME ROU ALTERNATIVE. ROUTE FROM N STREET, PROCE	0057621 - MADADENI TO MADADENI (SIBH ITLE TAXI RANK, TURN LEFT INTO TERMIN IT AT ALLEN STREET. STLE TAXI RANK, TURN RIGHT AT TERMINI CASTLE PRISON TURN RIGHT INTO ALLEN IN SAME ROUTE ACROSS N11, LEFT INTO D, TURN LEFT TO KILBARCHEN GOLF CLL IGHT INTO INGAGANE TOWNSHIP TURN L JTE TO MADADENI.	ASHA KILBARCHAN) US STREET, TURN RIGHT AT VOORTREKKER STREET, TURN LEFT AT KIRKLAND STREET, IS STREET, TURN LEFT AT SUTHERLAND STREET, TURN LEFT AT HOSPITAL VIA PROVINCIAL STREET, PROCEED TURN RIGHT INTON11 LADYSMITH ROAD, TURN RIGHT TO INDIAN KILBARCHEN VILLAGE, TURN LEFT AT 4TH AVENUE RETURN SAME ROUTE TURN LEFT INTO B RETURN SAME ROUTE TURN LEFT, AT BUTHELEZI STREET VIA OLD POWERSTATION. EFT INTO INGAGANE CLUB INTO 3RD AVENUE AT INGAGANE TOWNSHIP OFFICE RETURN S TERMINUS STREET, TURN LEFT AT TVOORTREKKER STREET, TURN RIGHT AT KIRKLAND ID STREET VIA ARBOR PARK SUBURB, TURN LEFT ENTER N11 TURN LEFT AT EN STREET VIA ARBOR PARK SUBURB, TURN LEFT ENTER N11 TURN RIGHT INTO P483
12.36 12.37	ROAD TO MADA PROCEED STRA APPROVED TAX 2202BR2202BR0 FROM MADADEN MADADENI SHO 2202BR2202BR0 FROM MADADEN	DENI, OSIZWENI AND UTRECHT, TURN RI IGHT ENTER VEZIBUHLE SETTLEMENT (K I RANK. ALTERNATIVE TO ROUTE 11TURN 0057631 - MADADENI TO ALL SECTIONS	SHT KARBOCHEM VIA KARBOCHEM PRÒCEED STRAIGHT VIA ROY POINT CEMETERY, NOWN AS EMPONGPONGWENI) RETURN WITH THE SAME ROUTE TO NEWCASTLE RIGHT TO BALLANGEIGCH AND RETURN AND TURN LEFT TO VEZIBUHLE.



12.39 2202Dh7203DE10030240 - MADADEINI 10 GWAQWA
 FROM NEWCASTLE TAXI RANK EXIT WITH VORTREKKER AND TURN LEFT 34 KIRKLAND STREET AND TURN LEFT TO 31 ALLEN STREET AND TURN
 LEFT TO MEMEL ROAD R34 AND TURN LEFT ON THE GRAVEL ROAD R722 AND TURN RIGHT R N5 AND TURN RIGHT TO MAPOI STREET AND LEFT TO QWAQWA TAXI RANK AND RETURN USING THE SAME ROUTE.
 12.40 2207GY2202DH10047662 - NQUTHU TO LADYSMITH

12.41

FROM NQUTHU TAXI RANK, INTO AND ALONG P36/1 (R68), LEFT INTO R33 TO DUNDEE, PASSING THROUGH DUNDEE ALONG VICTORIA STREET, INTO KAREL LANDMAN STREET, JOINING R68 AND PROCEED ALONG R68, BYPASSING GLENCOE, LEFT INTO ALONG N11-2 TO LADYSMITH. AT THE FIRST ROBOT, TURN LEFT INTO ILLING ROAD, AND PROCEEDS TO ILLING ROAD TAXI RANK AND RETURN ALONG THE FORWARDS ROUTE IN REVERSE K2NPR320008820L98657 - MADADENI TO NEWCASTLE MALL.

FROM MADADENI TOWNSHIP IN SECTION 7 ALONG BHUNGANE ROAD PROCEED TO MBALENHLE TRADING STORE, AND RETURN ALONG BHUNGANE STREET, RIGHT TO MP 1, PICK AND DROP, RIGHT TO MP1 STREET, PICK AND DROP, LEFT TO UNNAMED STREET, PICK UP PASSENGERS, RIGHT TO MM1 STREET, PICK UP PASSENGERS, RIGHT TO MAD 9 (NKOSI MMJ) NGUBANE), PICK UP PASSENGERS, RIGHT TO UNNAMED STREET PICK UP PASSENGERS, RIGHT TO UNNAMED STREET, PICK UP PASSENGERS, LEFT TO MR15 STREET, PICK UP PASSENGERS, RIGHT TO APARINCE MANGOSUTHU BUTHELEZI ROAD, LEFT TO PRINCE SHINGANGE ROAD, PICK UP PASSENGERS, RIGHT TO NKOSI BHAMBATHA ROAD, LEFT TO DR. F MDLALOSE STREET, LEFT TO AMAJUBA ROAD, PASS BP PETROL STATION, PASS AMAJUBA DISTRICT MUNICIPALITY OFFICES, RIGHT TO DR. MANDELA ROAD, RIGHT TO P483, PASS KWAMATHUKUZA, PICK AND DROP, LEFT TO N1, RIGHT TO ALLEN STREET, LEFT TO OAK STREET, LEFT TO NEWCASFLE MALL RAXI RANK AND RETURN ON THE SAME ROUTE TO MADADENI.

12.42 KZPRERC2813641 - NEWCASTLE TO GERMISTON FROM NEWCASTLE TAXI RANK EXIT WITH VOORTREKKER STREET PROCEED STRAIGHT AND TURN LEFT TO 34 KIRKLAND STREET AND TURN LEFT TO 31 ALLEN STREET, PROCEED STRAIGHT AND TURN LEFT OR OFF RAMP LEFT JOINING N11, PROCEED STRAIGHT AND JOIN MANDELA DRIVE, TURN LEFT TO ADELAIDE TAMBO STREET PROCEED STRAIGHT, TURN RIGHT TO JOIN GOVAN MBEKI DRIVE (R23) HEIDELBURG PROCEED STRAIGHT, TURN RIGHT JOINING N3, PROCEED STRAIGHT, OFF RAMP JOINING N2 HIGHWAY PROCEED STRAIGHT AND JOIN REFINERY ROAD, PROCEED STRAIGHT TO JACK STREET AND TURN RIGHT TO HIGH ROAD, LEFT TO PLANTATION STREET, PROCEED STRAIGHT TO GERMISTON TAXI RANK AND RETURN SAME ROUTE. ALTERNATIVE ROUTE

FROM NEWCASTLE TAXI RANK EXIT WITH VOORTREKKER STREET, PROCEED STRAIGHT AND TURN LEFT TO 34 KIRKLAND STREET AND TURN LEFT TO 31 ALLEN STREET PROCEED STRAIGHT AND TURN LEFT TO R34, AT T-JUNCTION TURN RIGHT TO R103 AND PROCEED STRAIGHT, AT 4 WAY STOP TURN LEFT TO R26 PROCEED STRAIGHT AND TURN RIGHT JOINING N3 PROCEED STRAIGHT AND OFF RAMP LEFT JOINING N2 HIGHWAY, PROCEED STRAIGHT AND JOIN REFINERTY ROAD, PROCEED STRAIGHT TO JACK STREET AND TURN RIGHT TO HIGH ROAD, TURN LEFT TO PLANTATION STREET, PROCEED STRAIGHT TO GERMISTON TAXI RANK AND RETURN SAME ROUTE.

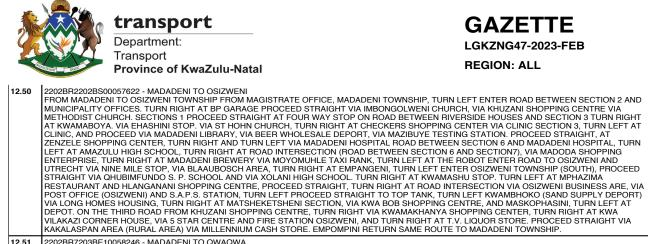
<b>K</b>		transport		0475775
25		transport Department:		GAZETTE
		Transport		LGKZNG47-2023-FEB
	Allowing Suff	Province of KwaZulu-Natal		REGION: ALL
1)	Application Nur	nber: APP0150872	2)	Gazette Number: LGKZNG47-2023-FEB
3)	Applicant: GM H ID NO. 65020602		4)	Applicant Address: HOUSE NO.8558
		ADADENI TAXI OWNERS ASSOCIATION		SECTION 5 2951
5)	Existing Licenc ID NO. NOT APP	e Holder: NOT APPLICABLE PLICABLE	6)	Existing Licence Holder Address: NOT APPLICABLE
7)	Type of application	tion: NEW OPERATING LICENCE	8)	Operating Licence Number: NOTAVAILABLE
9)	Vehicle Type: N	IINIBUS	10)	1 X 15 (SEATED) + 0 (STANDING)
11) 12.1	Region: AMAJU	BA ADENI TOWNSHIP SECTION 7 N FROM MBALENHLE TRAD		
	STOP TURN RIG SCHOOL TURN T-JUNCTION TU PROCEED STRA INKOSIBHAMBA PROCEED STRA MADADENI TOY PROCEED STRA AILWAY STATI TURN RIGHT JC LEFT, PROCEEL (DROP) AND JO TRAFFIC CYCLE JOINING ALBER RETAILER (PETI BEATERS. PRO BUILDERS WAR	IHT, GO STRAIGHT AT THE T JUNCTION TURN RIGHT JOI RIGHT, JOINING NKOSI J NGUBANE MAD 9 STR, THEN TU RN LEFT, JOINING (MR15 STR). PROCEED STRAIGHT AT NGHT THEN TURN LEFT JOINING PRINCE SHINGASE ROO THA ROAD (MADS STREET). PROCEED STRAIGHT THEN ' NGHT AT THE ROBOTS TURN LEFT JOINING AMAJUBA RO OTA GARAGE) PROCEED STRAIGHT PASS MADADENI'S NGHT AT THE ROBOTS TURN LEFT JOINING AMAJUBA RO OTA GARAGE) PROCEED STRAIGHT PASS MADADENI'S NGHT AT THE ROBOT TURN RIGHT JOINING P483. PROCE ON. PROCEED STRAIGHT AT THE T-JUNCTION OF N11 O IN ALLEN STREET. PROCEED STRAIGHT PASS BLACK RO O'S STRAIGHT AND AFTER THE CIRCLE, PROCEED AND TU IN THE QUEUE OF LOADING AND RETURN OPPOSITE RO 'TURN RIGHT/LEFT JOINING ALLEN STREET OR AT KEYY T WESSELS DRIVE (ASIPHEPHE DRIVE). PROCEED STRAIGHT CRO CEED STRAIGHT AT THE ROBOT PROCEED STRAIGHT CRO	INING MM1 S JRN RIGHT. I THE T-JUNC AD (MAD7 ST TURN LEFT J OAD (MAD2 S APS TURN RI EED STRAIG FF RAMP/TU OCK CASINC RN LEFT, PF OCK CASINC RN LEFT, PF UTE. EXIT N WAYS MOTO NIGHT WITH J OSSING N11, AAIGHT CRO	KHULU SUPER MARKET. PROCEED STRAIGHT BEFORE 4 WAY ITR. PROCEED STRAIGHT AT THE T.JUNCTION MUZIKAYISE J.P PROCEED STRAIGHT PASS MCEBOWOLWAZI J.P. SCHOLLO AT THE TION TURN RIGHT JOIN PRINCE MANGOSUTHU BUTHELEZI ROAD. TREET) PROCEED STRAIGHT THEN TURN JOINING AT THE Y.JUNCTION JOINING DR F MDLALOSE RD (MADA STREET) STREET). PROCEED STRAIGHT PASS BP PETROL STATION (BP GHT. JOIN DR NELSON MANDELA ROAD (MAD 1 STREET). HT PASS KEYWAY MOTORS GARAGE (PETROL GARAGE), PASS IRN LEFT JOINING THE NATIONAL ROAD (MAD 1 STREET). PROCEED STRAIGHT AT THE THIRD ROBOT (OAK STREET) TURN 30CEED STRAIGHT AT THE THIRD ROBOT (OAK STREET) TURN 30CEED STRAIGHT TO NEWCASTLE MALL TAXI RANK, OFFLOAD IEWCASTLE MALL TURN RIGHT INTO OAK STREET PASS THE IRS GARAGE (PETROL GARAGE) TURN RIGHT AT THE ROBOT, ALBERT WESSELS DRIVE PASS INDUSTRIAL SITE PASS VLAM PANEL SSING ALLEN STREET. TURN LEFT JOINING THE NEW ROAD, PASS E RANK AT THE MALL THEN OFFLOAD (DROP) AND JOIN THE
12.2	2100F51205S210	0057657 - NEWCASTLE TO VEREENIGING		
	AND TURN LEFT ENTER THE GEI	TO ROAD R34 TURN RIGHT TO R103 AND TURN LEFT TO	O R51 AND T D TURN LEFT	TO 34 KIRKLAND STREET AND TURN LEFT TO 31 ALLEN STREET URN RIGHT TO ROAD N3 AND TURN LEFT R54 TO VEREENIGING TO UNION STREET AND TURN LEFT TO BEACON FIELD ENTER TO
12.3	2100F521004P10	0057664 - NEWCASTLE TO DUNDEE.		
	STREET, TURN	RIGHT ENTER ALLEN STREET, PROCEED TURN LEFT TO IUTTERNSPRUT TURN LEFT TO DUNDEE ENTER LANDM/	N11 PROCE	ENTER VOORTREKKER STREET TURN LEFT TO KIRKLAND ED STRAIGHT TURN LEFT TO R621 VIA NDH ENTER PROCEED TURN LEFT ENTER DUNDEE APPROVED TAXI RANK RETURN WITH
12.4	FROM MADADE VOORTREKKER LEFT INTO N11 INTERSECTION BP GARAGE ON STRAIGHT VIA	ROAD PROCEED STRAIGHT TURN RIGHT TO P483 ROAD ENTER R34 ROAD PROCEED STRAIGHT TURN LEFT AT E ROAD TO VRYHEID, TURN RIGHT AT CROSS ROADS BEF	IT AT ALLEN VIA BLAAUE BLOODRIVEF FORE ENTEF PROCEED S	STREET PROCEED STRAIGHT VIA ARBOR PARK SUBURB, TURN NOSCH OSIZWENI TO UTRECHT, TURN RIGHT AT UTRECHT ROAD R ENTER R33 ROAD AND R34 PROCEED STRAIGHT VIA STILWATER RING VRYHEID PROCEED ON R34 ROAD VIA VRYHEID PROCEED TRAIGHT ON R34 ENTER EMPANGENI MAIN ROAD TURN RIGHT AT
12.5	FROM NEWCAS			ENTER VOORTREKKER STREET TURN LEFT AT KIRKLAND STREET, T, TURN LEFT ENTER LADYSMITH APPROVED TAXI RANK RETURN
12.6		0057623 - NEWCASTLE TO NEWCASTLE (IMPONDO/BAHL		
	STREET, VIA PIO PROCEED VIA O CHEMSFORD R CHEMPSFORD I SAME ROAD R6	CK N PAY SHOPPING CENTRE, PROCEED STRAIGHT VIA IALTEX GARAGE (PETROL), VIA RICHVIEW CIVIC HALL, VI DAD, VIA FARMERS ASSOCIATION AUCTION SALE, TURN ROAD, PROCEED STRAIGHT. AT CHEMPSFORD DAM, TUR	CAPRICORN IA BABS SCF I RIGHT TO F RN RIGHT IN RKS. RETURN	JRN LEFT AT GURTHERLAND STREET, TURN RIGHT AT SCOTTS IA HOTEL, ENTER BOUNDARY STREET AT LENOXTON TOWNSHIP, 3AP YARD, VIA NCANDU COMBINED SCHOOL, TURN LEFT AT ROAD D502 TO EKUSENI YOUTH DEVELOPMENT CENTRE, ENTER ITO ROAD R621 TO BAHLOKAZI HIGH SCHOOL. RETURN WITH THE N WITH THE SAME ROUTE FROM GIJIMA SCHOOL R621, TURN 'PROVED TAXI RANK.
12.7	2100F52202BQ0	0057662 - NEWCASTLE TO NORMANDEEN		
		TLE TAXI RANK EXIT WITH TERMINUS STREET TURN LEF TH ROAD P39 TO NORMANDIEN PICK AND DROP RETUR		HERLAND STREET TURN RIGHT WITH SCOTT STREET TO SAME ROUTE.
12.8	FROM NEWCAS TURN RIGHT TO ALEXANDRA RO	) N11, TURN LEFT TO HELPMEKKAR, TURN TO PETERS R AD, TURN RIGHT TO HARDING STREET ENTER APPROVI	ROAD, TURN	LEFT TO KIRKLAND STREET, TURN RIGHT ENTER ALLEN STREET, RIGHT TO COLENSE ROAD, TURN LEFT TO R103, ENTER RT TAXI RANK. RETURN WITH THE SAME ROUTE TO NEWCASTLE.
12.9	FROM NEWCAS STREET, TURN INDUSTRIAL, TU		N LEFT TO HE	ENTER VOORTREKKER STREET, TURN LEFT TO KIRKLAND ELPMEKKAR ROAD, TURN RIGHT TO PETERS ROAD THROUGH CHURCH STREET, TURN LEFT TO EAST STREET ENTER IEWCASTLE.

		trancnart		0 A 7 F T F
M		transport		GAZETTE
Sh		Department: Transport		LGKZNG47-2023-FEB
		Province of KwaZulu-Natal		REGION: ALL
12.10	FROM NEWCAS KIRKLAND STRE PETERS ROAD,	ET, TURN RIGHT ENTER ALLEN STREE TURN RIGHT TO COLENSO ROAD, TURI GHT TO MNGENI ROAD ENTER APPROV	ACROSS TERMINUS STREET, TURN RIGHT AT V T PROCEED STRAIGHT, TURN RIGHT TO N11, TU N LEFT TO R103, TURN LEFT TO N3, TURN LEFT ED DURBAN TAXI RANK CORNER OF UMNGENI	JRN LEFT TO HELPMEKKAR, TURN RIGHT TO TO ALICE STREET, TURN LEFT TO ALBERT
12.11	MADADENI TO S FROM MADADEI UTRECHT, TURI RIVER ENTER R STRAIGHT VIA E ENTER R618 RO	N RIGHT AT UTRECHT ROAD INTERSEC 33 AND R34 TO VRYHEID PROCEED STI BHEKUZULU TOWNSHIP ENTER R69 RO/	CAVAN FARM ROBOT, TURN LEFT ROAD INTERS TION ENTER R34 ROAD PROCEED STRAIGHT VI. RAIGHT AT CROSS ROADS BEFORE REACHING YO LOUWSBURG, PROCEED STRAIGHT VIA DRIE T HOSPITAL TO NONGOMA TOWN PROCEED ST	A NHLAZADELO SCHOOL, TURN LEFT AT BLOOD VRYHEID ON REACHING R34 ROAD PROCEED
12.12	FROM APPROVE KIRKLAND STRE RIGHT INTO P48	ET, TURN RIGHT AT ALLEN STREET PR 13 ROAD VIA OSIZWENI ROAD TO UTRE 13 CROSSROAD PROCEED ACROSS R33	D STRAIGHT ACROSS TERMINUS STREET INTO OCEED STRAIGHT, VIA ARBOR PARK SUBURB, CHT, TURN RIGHT AT UTRECHT ROAD INTERSEC ROAD ENTER P54 ROAD TO NQUTHU APPROVI	TURN LEFT ENTER N11 ROAD THEN TURN CTION ENTER R34 ROAD. PROCEED STRAIGHT
12.13	FROM APPROVE KIRKLAND STRE INTO P483 ROAI BLOOD RIVER P	ET, TURN RIGHT AT ALLEN STREET PR D VIA OSIZWENI TO UTRECHT, TURN RI ROCEED STRAIGHT ACROSS R33 ROAI	D STRAIGHT ACROSS TERMINUS STREET INTO OCEED STRAIGHT, VIA ARBOR PARK SUBURB. GHT AT UTRECHT ROAD INTERSECTION ENTER D ENTER P54 ROAD TO NQUTHU, TURN LEFT AT T TO MONDLO TAXI RANK. RETURN SAME ROUT	TURN LEFT ENTER N11 ROAD, TURN RIGHT ROAD R34 ROAD. PROCEED STRAIGHT AT KWAGRACE SHOPPING CENTRE PROCEED
12.14	FROM NEWCAS ACROSS TERMI PROCEED STRA TURN LEFT AT (	NUS STREET, INTO VOORTREKKER STA NGHT VIA ARBOR PARK SUBURBS, TUR CAVERN ROBOT TO (PICK UP POINT) SE	0 VRYHEID SECTION 6 TO VRYHEID FROM NEWCASTLE TAX REET, TURN LEFT AT KIRKLAND STREET, TURN N LEFT ENTER N11 ROAD PROCEED STRAIGHT, CTION 6 RETURN THE SAME ROAD TO CAVERN RECHT ROAD INTERSECTION ENTER R34 ROAD	RIGHT AT ALLAN STREET (MAIN STREET) , TURN RIGHT INTO P483 PROCEED STRAIGHT I ROBOT, TURN LEFT AT ROBOT, ENTER P483
12.15	2100F571005R10	0057656 - NEWCASTLE TO FRANKFORT		
	AND TURN LEFT	TO ROAD R34 TURN RIGHT TO R103 A	ER STREET AND TURN LEFT TO 34 KIRKLAND S ND TURN LEFT TO R34 ENTER WITH BACK STRE K IN FRANKFORT AND RETURN USING THE SAM	ET FRANKFORT WITH RIGHT AND TURN RIGHT
12.16	FROM NEWCAS		ER STREET TURN LEFT TO 34 KIRKLAND STREE WITH KERK STREET AND TURN RIGHT WITH CI	
12.17	FROM NEWCAS		የ EET TURN LEFT TO 34 KIRK STREET TURN LEFT REET TO APPROVED MEMELSDORP TAXI RANK .	
12.18	2100F58100MX1	0057650 - NEWCASTLE TO WITBANK		
	ENTER VOLKRU R39 TO MARGEZ CLER STREET T VOLKTREKER S	ST WITH LAINGSNEK STREET TO AMES ZON ENTER WITH R39 TURN RIGHT TO URN LEFT WITH R545 TURN LEFT TO P TREET TURN LEFT TO EADIE STREET II	R STREET AND TURN LEFT TO 34 KIRKLAND STF FOORT N11 ENTER WITH SCHEOING STREET TI 717 TURN LEFT TO R39 TO BETHAL ENTER WITH ROVINCIAL ROAD TO WITBANK ENTER WITH PR N WITBANK TO APPROVED WITBANK TAXI RANK	URN LEFT TO SYBRAND VAN NIE KERK STREET H R545 CHURCH STREET TURN RIGHT WITH OVINCIAL STREET TURN RIGHT TO
12.19	FROM NEWCAS STRAIGHT. TUR STRAIGHT TO C PROCEED STRA	N LEFT AT KIRKLAND STREET, TURN LE HARLESTOWN ENTER LANGS NEL STR IGHT TO VUKUZAKHE TOWN SHIP PRO	EET, TURN RIGHT AT VOORTREKKER STREET, T EFT INTO ALLEN STREET PROCEED STRAIGHT, " EET AT VOLKRUST PROCEED STRAIGHT, TURN CEED ALONG R543 ENTER VAN REBECK STREE DOM ENTER R54 PROCEED STRAIGHT VIA DUIKI	TURN LEFT NEAR RTI OFFICE ROAD PROCEED RIGHT AT DE KOCK STREET INTO R543, T AT WAKKERSTROOM, TURN LEFT AT KRUGER
12.20	2100F58201I410	057649 - NEWCASTLE TO PIET RETIET		
	AND TURN LEFT AMABOLA ENTE STREET AND TU	VOLKRUST ROAD N11 ROAD TO VOLK R WITH R543 TO PIET RETIEF ENTER W JRN LEFT WITH MARK STREET ENTER II	ER STREET AND TURN LEFT TO R34 KIRKLAND : RUST WITH LAINGSNEK STREET AND TURN RIG ITH KRUGER STREET AND TURN WITH WEST EI NTO APPROVED TAXI RANK IN PIET RETIEF AND	HT TO ROAD R543 TO WAKKERSTROOM TO ND STREET AND TURN LEFT WITH BRAND
12.21	FROM NEWCAS ENTER TO VOLM TO MARGEZON SCHWEPING ST RETURN USING	KRUST WITH LAINGSNEK TO AMEEFOOI ENTER WITH R39 TURN RIGHT TO R17, REET, TURN LEFT TO CHURCH STREET THE SAME ROUTE.	R STREET AND TURN LEFT TO R34 KIRKLAND S RT N11 ENTER WITH SCHEPING STREET, TURN TURN RIGHT TO R39 TO BETHAL TURN LEFT N TURN LEFT AND TURN RIGHT TO CLER STREE	LEFT TO SYBRANDS VAN NIE KERK STREET R39 17 ERMELO ROAD ENTER TO BETHAL
12.22	2100F582026010	057648 - NEWCASTLE TO ERMELO		
	AND TURN LEFT ERMELO WITH P	TO JOIN N11 ROAD TO VOLKRUST ENT	ER STREET AND TURN LEFT TO 34 KIRKLAND S' TER TO VOLKRUST WITH LAINGSNEK STREET AI BERT STREET AND TURN LEFT TO ENNIS STREI HE SAME ROUTE.	REMESFORT ENTER WITH N11 ROAD TO
12.23	FROM NEWCAS	OAD VOLKRUST ENTER TO VOLKRUST V	STREET, TURN LEFT TO R34 KIRKLAND STREET VITH LAINGNEK STREET, TURN LEFT TO SAREL IT WITH LOUWES STREET, TURN RIGHT TO LAI	

		<b>transport</b> Department: Transport <b>Province of KwaZulu-Natal</b>	GAZETTE LGKZNG47-2023-FEB REGION: ALL
12.24	2100F58203DW	10057647 - NEWCASTLE TO SECUNDA	
	TURN LEFT TO RIGHT TO DANE TO BOUMANN S	JOIN N11 ROAD TO VOLKRUST ENTER TO PIENAAR STREET ROAD R23 ENTER TO ST STREET R50 AND TURN RIGHT TO ROAD R	EET AND TURN LEFT TO R34 KIRKLAND STREET AND TURN LEFT TO 31 ALLEN STREET AND VOLKRUST WITH LAINGSNEK STREET AND TURN LEFT TO JOUBERT STREET AND TURN ANDERTON WITH BOTHA STREET AND TURN RIGHT TO LOMBATH STREET AND TURN LEFT 546 AND TURN RIGHT TO A LUTHULI STREET AND TURN LEFT TO SEOKODIBENG ENTER TO REET EXIT WITH ETTINNE ROSSEAU RETURNING THE SAME ROUTE.
12.25	2100F58207B61	0057659 - NEWCASTLE TO AMERSFOORT	
		OLKRUST ENTER VOLKRUST WITH LAING	REET TURN LEFT WITH 34 KIRKLAND STREET AND TURN LEFT TO 31 ALLEN STREET AND JOIN SNEK STREET N11 AMERSFOORT ENTER WITH SCHEDING STREET INTO APPROVED TAXI
12.26	FROM TAXI RA STREET, PROC TURN RIGHT IN STRAIGHT VIA	EED STRAIGHT TURN RIGHT AT DRAKENS TO AMETHYST ROAD PROCEED STRAIGHT	T VOORTREKKER STREET TURN LEFT INTO KIRKLAND STREET, TURN LEFT INTO ALLEN BURG DRIVE PROCEED STRAIGHT, VIA MONTE VISTA, TURN LEFT INTO AQUAMARINE DRIVE, I TURN RIGHT AT DRAKENSBURG DRIVE, TURN LEFT INTO VICTORIA ROAD PROCEED CENTRE, TURN RIGHT AT ROBOT INTO ALLEN STREET PICK AND DROP TO AND FROM.
12.27	FROM NEWCAS (MAIN STREET) OSIZWENI, UTR INTERSECTION PROCEED ON F	PROCEED STRAIGHT TO ARBOR PARK SU IECHT TURN RIGHT AT UTRECHT ROAD IN ENTER R33 AND R34 PROCEED STRAIGHT R34 TO BHEKZULU TOWNSHIP ENTER R69 I	OSS TERMINUS STREET TURN LEFT AT KIRKLAND STREET TURN RIGHT AT ALLEN STREET JBURB TURN LEFT ENTER N11 ROAD, PROCEED STRAIGHT TURN RIGHT INTO R483 TO TERSECTION ENTER R34 ROAD PROCEED STRAIGHT TURN LEFT AT BLOODRIVER ROAD T TO STILWATER BP GARAGE TURN RIGHT AT CROSS ROAD BEFORE REACHING VRYHEID ROAD TO LOUWSBURG TURN LEFT AT ROAD INTERSECTION ENTER R66 ROAD TO MAGUDU, R PONGOLA TAXI RANK RETURN SAME ROUTE TO NEWCASTLE.
12.28	FROM NEWCAS ALLEN STREET R621 ROAD TO	PROCEED STRAIGHT TO ARBOR PARK SU	T, TURN LEFT AT VOORTREKKER STREET TURN LEFT KIRKLAND STREET, TURN RIGHT INTO JBURB, TURN RIGHT INTO N11 ROAD PROCEED STRAIGHT TO BALLENGICH TURN LEFT INTO IGHT TURN RIGHT ENTER DANNHAUSER TOWN TURN LEFT TO DANNHAUSER APPROVED
12.29	2202BQ2207B50	00057663 - NEWCASTLE TO UTRECHT	
			REET TURN LEFT TO 34 KIRKLAND STREET AND TURN LEFT TO 31 ALLEN STREET AND TURN O AND TURN LEFT TO UTRECHT INTO APPROVED TAXI RANK AND RETURN BACK USING THE
12.30	FROM NEWCAS KIRKLAND STRI STRAIGHT, TUF STRAIGHT, TUF PROCEED STRA	EET, TURN RIGHT AT ALLEN STREET PROC RN RIGHT INTO P483 VIA OSIZWENI TO UTF RN LEFT AT BLOOD RIVER ENTER R33 ROA	IURG 30SS TERMINUS STREET INTO VOORTREKKER STREET PROCEED STRAIGHT, TURN LEFT AT 2EED STRAIGHT VIA ARBOR PARK SUBURB, TURN LEFT ENTER N11 ROAD PROCEED 3ECHT, TURN RIGHT AT UTRECHT ROAD INTERSECTION ENTER R34 ROAD PROCEED 1D AND R34 PROCEED STRAIGHT TO VRYHEID, TURN LEFT AT STILWATER BP GARAGE 3BURG TURN RIGHT AT KRUGER STREET PROCEED STRAIGHT ENTER PAULPIETERSBURG
12.31	STRAIGHT, TUF N11 ROAD PRO ROAD PROCEE BP GARAGE PR	RN LEFT AT KIRKLAND STREET, TURN RIGH CEED STRAIGHT, TURN RIGHT INTO P483 ' D STRAIGHT, TURN LEFT AT BLOOD RIVEF	PROCEED STRAIGHT ACROSS TERMINUS STREET INTO VOORTREKKER STREET PROCEED 4T AT ALLEN STREET PROCEED STRAIGHT VIA ARBOR PARK SUBURB, TURN LEFT ENTER VIA OSIZWENI TO UTRECHT, TURN RIGHT AT UTRECHT ROAD INTERSECTION ENTER R34 8 ENTER R33 ROAD AND R34 PROCEED STRAIGHT TO VRYHEID, TURN LEFT AT STILWATER AULPIETERSBURG TURN RIGHT AT KRUGER STREET PROCEED STRAIGHT ENTER O NEWCASTLE.
12.32	FROM NEWCAS TO JOIN ROAD STREET ROAD	N11 TO VOLKRUST TO ENTER VOLKRUST	STREET TURN LEFT TO R34 KIRKLAND STREET AND TURN LEFT 31 ALLEN STREET AND TURN WITH LAINGSNEK STREET AND TURN LEFT TO JOUBERT AND TURN RIGHT TO DANPIENAAR REET TURN RIGHT TO VRY STREET ENTER TO APPROVED STRANDERTON TAXI RANK EXIT THE SAME ROUTE.
12.33	2202BQ8203FF1	10189337 - NEWCASTLE TO WITBANK	
	ENTER VOLKRU R39 TO MARGE	JST WITH LAINGSNEK STREET TO AMESFO ZON ENTER WITH R39 TURN RIGHT TO R1	STREET AND TURN LEFT TO 34 KIRKLAND STREET AND TURN LEFT INTO 31 ALLENSTREET DORT N11 ENTER WITH SCHEOING STREET TURN LEFT TO SYBRAND VAN NIE KERK STREET 7 TURN LEFT TO R39 TO BETHAL ENTER WITH R545.
12.34	FROM MADADE PASS MAGISTR STATION KARB	ATE OFFICE PROCEED TO TURN RIGHT AT	E, TURN RIGHT BETWEEN SECTION 5 AND SECTION 2 TURN RIGHT TO MAJUBA COLLEGE TINGAGANE RIVER PROCEED TO MATUKUZA ROBOT PROCEED STRAIGHT TO RAILWAY D TURN RIGHT INTO ALLEN STREET TO NEWCASTLE LEFT R34 RIGHT R103 RIGHT N3 RIGHT RANK AND RETURN.
12.35		0057611 - MADADENI TO NEWCASTLE	
	RIVERSIDE HOU SECTION 1 RAN PROCEED STRJ STATION MADA STATION MATU LEFT ENTER RC ENTER NEWCA	JSING AT FOUR WAY STOP PROCEED STR IK PROCEED STRAIGHT, TURN LEFT AT KV AIGHT, TURN RIGHT EMBONGOLWENI CHU DENI AT ROBOT, TURN RIGHT TO INGAGAI KUSA NEW TOWNSHIP AT KEYWAY MOTOI JAD N11 AND TURN RIGHT INTO ALLEN ST	HOUSING AND THE RIVERSIDE PROCEED STRAIGHT ON ROAD BETWEEN SECTION 3 AND IAIGHT VIA METHODIST CHURCH VIA SECTION 1 CLINIC AND TAXI RANK, TURN RIGHT AT VAMAVUSO CORNER HOUSE PROCEED STRAIGHT, TURN LEFT AT LUTHERAN CHURCH INCH, VIA BP GARAGE, VIA AMAJUBA DISTRICT OFFICE IKHWEZI SECTION AND VIA SAPS NE INTERSECTION, TURN RIGHT AT THE ROBOT CROSSING INGAGANE RIVER VIA RAILWAY RS (MATUKUSA) ROBOT PROCEED STRAIGHT VIA RAILWAY STATION KARBOCHEM, TURN REET TO NEWCASTLE, VIA ARBOR PARK TOWN HOUSES, PROCEED ON ALLEN STREET TURN RIGHT AT VOORTREKKER STREET PROCEED STRAIGHT ACROSS TERMINUS STREET ENI TOWNSHIP.
	OR		
	ENGINEERING KARDBRO TES TURN RIGHT AT RIGHT INTO VO	INDUSTRY. PROCEED STRAIGHT VIA ENGII TING STATION, TURN RIGHT ENTER HARD\ F BP GARAGE AND BRAD LOWS FURNISHE	WESSELS ROAD VIA EMABHODINI NEWCASTLE TEXTILE INDUSTRIES AND HEAVY NE GARAGE. VIA FOUR WAY STOP PROCEED STRAIGHT, TURN RIGHT AT ROBOT VIA WICK STREET, TURN LEFT AT KINGS HOTEL INTO HARDING STREET PROCEED STRAIGHT, RS, INTO ALLEN STREET PROCEED STRAIGHT, TURN LEFT AT KIRKLAND STREET, TURN T ACROSS TERMINUS STREET ENTER NEWCASTLE APPROVED TAXI RANK. RETURN WITH

		transport		CAZETTE
200		Department:		GAZETTE LGKZNG47-2023-FEB
		Transport		REGION: ALL
	SISTEMANE SAUR	Province of KwaZulu-Nata	1	REGION. ALL
12.36	FROM MADADEI COLLEGE, MAG KWASBALI TAVE STRAIGHT TO B INGAGANE ROA (MATUKUSA) RO NEWCASTLE IN' AT VOORTREKK MADADENI TOW	STRATE OFFICE. OR FROM MADADEN IRN (BETWEEN 2 AND 3), TURN LEFT M P GARAGE, AMAJUBA DISTRICT MUNI D INTERSECTION. TURN RIGHT AT TH IBOT PROCEED STRAIGHT TO RAILWA TO ARBOR PARK TOWN HOUSES, PRO ER STREET PROCEED ACROSS TERM INSHIP	JRN LEFT INTO BEER WHOLESALE, TURN RIGHT A II LIBRARY, TURN RIGHT TO ROAD INTERSECTION AETHODIST CHURCH, PROCEED TO SECTION 1 CL CIPALITY OFFICE, IKHWEZI SECTION/POLICE STA E ROBOT CROSSING INGAGANE RIVER TO MATUM Y STATION KARBOCHEM. TURN LEFT ENTER ROA CEED ON ALLEN STREET ENTER NEWCASTLE. TU INUS STREET ENTER APPROVED NEWCASTLE TA	I BETWEEN SECTION 2 AND 3, TURN LEFT TO LINIC, KHUZANI SHOPPING CENTRE, PROCEED TION, TURN RIGHT AT ROBOT, TURN RIGHT TO KUSA NEW TOWNSHIP AT KEYWAY MOTORS AD N11 AND RIGHT INTO ALLEN STREET TO JRN LEFT AT KIRKLAND STREET, TURN RIGHT
12.37	FROM MADADEI BHEKUKUPHIW/ TO KWASBALI T MUNICIPALITY C ROBOT, ENTER TURN ENTER RI N11. TURN RIGH	A RESTAURANT, LEFT AT EHASHINI ST AVERN, TURN LEFT AT METHODIST CI PFICE, INTO IKHWEZI SECTION, TO M ROAD 0483 FROM UTRECHT, OSIZWEI GHT ALLEN STREET AT KEYWAY MOT IT AT ALLEN STREET TO NEWCASTLE, STREET, PROCEED ACROSS TERMIN	IO NEWCASTLE TSHENI AMHLOPHE TO ENYOKENI SECTION 3, TU TSHENI AMHLOPHE TO ENYOKENI SECTION 3, TU OP TO ST JOHN CHURCH, TURN RIGHT TO WARDS UNCH, TO CLINIC NO.1 AT SECTION 1 TO SECTIO ADADENI POLICE STATION, TURN RIGHT AT ROBG NI TO NEWCASTLE, TURN RIGHT AT KEYWAY MOT ORS PROCEED STRAIGHT, INTO RAILWAY STATIC PROCEED ON ALLEN STREET, TURN LEFT AT KIE US STREET ENTER APPROVED NEWCASTLE TAXI	S SHOPRITE CENTRE, RIGHT AT CLINIC NO.7, N1, TURN LEFT AT BP GARAGE, TO AMAJUBA DT, RIGHT AT INGAGANE INTERSECTION FORS TO EMABHODI, PROTECTION SERVICE N, KARBOCHEM OFF-RAMP TURN LEFT ENTER RICLAND STREET, TURN RIGHT AT
	ENTER N11, TUP	T SAME AS ABOVE BUT AT KEYWAY M IN RIGHT AT ALLEN STREET TO NEWC	IOTORS PROCEED STRAIGHT, TO RAILWAY STATI ASTLE, PROCEED STRAIGHT INTO ARBOR PARK RETURN SAME ROUTE TO MADADENI TOWNSHIP.	SUBURBS PROCEED ALONG TERMINUS
12.38	FROM ZENZELE FOR DEAF, TUR POLICE STATIO TOWNSHIP. AT I AT ROBOT, PRO OFFICE, VIA KHI MADADENI POLI PROCEED STRA TEXTILE INDUS PROCEED TURN KHUZANI SHOPI	N LEFT CLINIC NO.5, SECTIONS, VIA N N, TURN RIGHT TO INGAGANE INTERS SEWAY MOTORS (MATUKUSA) ROBOT CEED. TURN LEFT AT CLINIC 3 SECTIO JZANI SHOPPING CENTER, LEFT AT BI CE STATION ROBOT, PROCEED STRA JGHT, TURN AT KEWAY MOTORS INTO TRIES OFFLOAD AND LOAD ALL AROU I LEFT AT CLINIC 3 SECTION 3 VIA KW. "ING CENTER, LEFT AT BP GARAGE V	(TEXTILE INDUSTRY) MADADENI HOSPITAL, TURN LEFT AT THOKOZA S TOBEKO L. P. SCHOOL, TURN LEFT OR RIGHT AM ECTION, TURN RIGHT AT THE ROBOT CROSSING TURN RIGHT AT INTERSECTION BETWEEN 5 AND DN 3 VIA KWASIBALI TAVERN, TURN LEFT AT METI GARAGE, VIA MAGISTRATE VIA AMAJUBA DISTR GHT TURN RIGHT INTO P483 ROAD TO MATUKUS A SIPHEPHE ROAD PROCEED STRAIGHT ENTER 4 ND TEXTILE INDUSTRIES OR RETURN WITH SAME ASBALI TAVERN, LEFT AT METHODIST, VIA SECTIO A MAGISTRATES OFICE VIA AMAJUBA DISTRICT OR RETURN WITH SAME ROUTE TO APPROVED C	AJUBA COLLEGE, VIA MAGISTRATE OFFICE, VIA INGAGANE RIVER, VIA MATUKUSA NEW 2 TOWARDS BEER WHOLESALE, TURN LEFT HODIST, VIA SECTION I, VIA AMAJUBA DISTRICT IICT, VIA IKHWEZI SECTION, TURN RIGHT AT A NEW SETTLEMENT (PICK AND DROP) ALBERT WESSELS DRIVE TO NEWCASTLE ROUTE TO MADADENI APPROVED TAXI RANK. DN 1, VIA AMAJUBA DISTRICT OFFICE, VIA VIA IKHWEZI SECTION, RIGHT AT MADADENI
12.39	FROM BREWER TURN RIGHT AC STRAIGHT, TUR ROAD INTERSE( VIA AMAJUBA TI OFFICE PROCEI VIA RAILWAY SI TOWN HOUSES,	ROSS ROAD MOYOMUHLE TAXI RANK N LEFT ZENZELE SHOPPING CENTER ZTION SHORT HOMES. VIA CRIPPLE C ECHNOLOGY CENTRE, LEFT ENTER R ED STRAIGHT TO INGAGANE RIVER, V ATION, KARBOCHEM, TURN LEFT ENT PROCEED ON ALLEN STREET ENTER	) TO NEWCASTLE ERN (KWAMSIMANGO), TURN LEFT AT BREWERY, , TURN RIGHT AT KWADLAMINI CORNER HOUSE E AT SECTION 5, PROCEED BETWEEN SECTIONS AN ENTRE VIA EDUCATION (OFFICE CIRCUIT OFFICE) DAD FROM OLD KZT DEPOT, BEER WHOLESALER, A MATUKUSA NEW TOWNSHIP. AT KEWAY MOTOI TER ROAD N11 AND RETURN RIGHT INTO ALLEN S NEWCASTLE, TURN LEFT AT KIRKLAND STREET, WCASTLE TAXI RANK. RETURN WITH SAME ROUT	3ETWEEN HOSPITAL AND SECTION 6, PROCEED ND MADADENI HOSPITAL. TURN RIGHT AT 9 ROAD BETWEEN SECTION 5 OPENING VELD, VIA AMAJUBA COLLEGE, VIA MAGISTRATE RS (MATUKUSA) ROBOT PROCEED STRAIGHT TREET TO NEWCASTLE, VIA ARBOR PARK TURN RIGHT AT VOORTREKKER STREET,
12.40	FROM N SECTIO CLINIC OR RIGH MUZIKAYISE JUI BREWERY VIA V CENTRE. AT RO INGAGANE ROB ROAD. VIA LIGH LEFT AT KIRKLA	T, TURN RIGHT ENTER M SECTION. TI NIOR PRIMARY, TURN RIGHT ENTER L INGINIA SUPERMARKET, VIA MADADE BOT TURN RIGHT ENTER MAIN ROAD OT CROSS-OVER INGAGANE RIVER TI T AND TEXTILE INDUSTRIES EMABHOI	AT ENTER P SECTION ENTER ROAD FROM P1 ST JRN RIGHT AT ROAD INTERSECTION VIA DEDANG SECTION STRAIGHT TURN LEFT ON ROAD BETWI NI LIGHT INDUSTRIES, VIA BINDA HARDWARE MO P483 FROM NEWCASTLE TO OSIZWENI, BUFFALO JRN LEFT AT KEYWAY MOTORS ROBOT INTO ASIF DINI TO NEWCASTLE VIA PROTORTORON SERVICE T IEKKER STREET PROCEED ACROSS TERMINUS S	IFUNDE HIGH SCHOOL, TURN LEFT EEN SECTION 7 AND SECTION 6 TO MADADENI YOMUHLE TAXI RANK AND COMMUNITY FLATS AND UTRECHT TO NEWCASTLE AT PHEPHE ROAD ENTER ALBERT WESSELS TURN RIGHT ALLEN STREET PROCEED TURN
12.41	FROM R-SECTIC VIA ZENZELE SI AMAJUBA TECH SERVICE, TURN ASIPHEPHE RO, ALTERNATIVE R FROM EGESINI SCHOOL, TURN SUPERMARKET AMAJUBA TECH STRAIGHT, VIA I PROTECTION SI	IOPPING COMPLEX, VIA MADADENI H NOLOGY CENTRE, TURN LEFT ENTER LEFT AT INGAGANE INTERSECTION F AD, PROCEED STRAIGHT ENTER ALBE OUTE SECTION 7 R VIA KHULAKAHLE CRÈCH LEFT AT L POST OFFICE BOX, TURN L VIA MADADENI HOSPITAL, TURN RIG NOLOGY, TURN LEFT, ENTER SECTIO KHWEZI STATION, TURN RIGHT AT AS ERVICES, TURN RIGHT, ENTER ALLEN STREET, PROCEED ACROSS TERMIN.	TER ROAD BETWEEN R-SECTION AND SECTION 6 DSPITAL, TURN RIGHT AT INTERSECTION, VIA CRI SECTION 2, VIA AMAJUBA COLLEGE, VIA MAGISTI OBOT ROAD 483, VIA MATUKUSA NEW SETTLEME RT WESSELS ROAD, VIA EMABHODINI TEXTILE AN HE, VIA MCEBOWOLWAZI PRIMARY SCHOOL, TURN EFT AT HOUSE L597, TURN RIGHT AT MAZULU HIG HT AT ROAD INTERSECTION, VIA CRIPPLE CENTR N 2 ROAD, VIA AMAJUBA COLLEGE, VIA MAGISTRA IPHEPHE ROAD, ENTER ALBERT WESSELS ROAD, STREET, PROCEED STRAIGHT, TURN LEFT AT KIF AL STREET, ENTER NEWCASTLE APPROVED TAXI	PPLE CENTRE AND VIA CIRCUIT OFFICE, VIA RATES OFFICES AND MADADENI POLICE NT, AT AMATUKUSA ROBOT, TURN RIGHT INTO ND LIGHT INDUSTRIES. N RIGHT AT MCEBOWOLWAZI PRIMARY GH SCHOOL, TURN LEFT AT ZENZELE E, VIA EDUCATION CIRCUIT OFFICE, VIA ATES OFFICE AND SAPS STATION, PROCEED , VIA AMABHODIN PROCEED STRAIGHT, VIA RALAND STREET, TURN RIGHT AT
12.42	LISTER FARM/SI THEKU RIVER/B AT MKHULUKHU TURN LEFT AT L ENTERPRISE, TI MATERIAL SUPF NEWCASTLE TO ALBERT WESSE RIGHT INTO ALL	UTHELEZI SHOP 1087, VIA HLONIPHAN LU STORE, TURN RIGHT AT KUSAKUS OKOTHWAYO BRICK BLOCKS, TURN F JRN RIGHT AT MADADENI BREWERY 'LY STORE, STRAIGHT MOYOMUHLE T OSIZWENI UTRECHT- STRAIGHT ACR LS DRIVE OR STRAIGHT, VIA RAILWAY	SIZAMOKUHLE PRIMARY, VIA FAMILY PACK STORI II REST ON THE RIGHT, ENTER P 1 SECTION (MTN A/SOMETHING XM SECTION, VIA EYAKHO COMPL RIGHT AT EKHAMDUZE LIQUOR STORE L SECTION /IA VIRGINIA SUPERMARKET, VIA MADADENI LIGH AXI RANK VIA COMMUNITY CENTRE. AT ROBOT AXI RANK VIA COMMUNITY CENTRE. AT ROBOT OSS INGAGANE RIVER ROBOT TO THE NEXT ROB ( STATION KARBOCHEM OFF-RAMP, TURN LEFT E HTI INTO TOWN (ALLEN STREET) TURN LEFT AT	ARIAL) BUHLEBOMSHADÓ SHOP, TURN LEFT EX GO STRAIGHT VIA EKUPHAKAMENI STORE, I, VIA MADODA BUTCHERY AND CAFÉ IT TEXTILE INDUSTRIES, VIA BINDA BUILDING URN RIGHT ENTER MAIN ROAD FROM 300T VIA KEYWAY MOTORS, RETURN RIGHT TO NTER N11 ABOUT 1 KILOMETER DRIVE TURN

		<b>transport</b> Department: Transport Province of KwaZulu-Natal	GAZETTE LGKZNG47-2023-FEB REGION: ALL
12.43	FROM P1 SECTII RIGHT ENGULUE LEFT AT LOKOTI INTERSECTION, AT EYETHU MOT CENTRE ENTER CRIPPLE CENTF MAGISTRATES ( MATUKUSA NEW EMABHODINI PF VIA KADBRO VE PROCEED STRA TURN LEFT AT K	BENI ÖR KUSAKUSA ENTER M-SECTION HWAYO BRICK & TILE SUPPLY, TURN RI ENTER ROAD BETWEEN SECTION 7 (LC TORS SPARES. PROCEED STRAIGHT ON ROAD BETWEEN SECTION 5 MADADEN E, VIA CIRCUIT OFFICE, VIA AMAJUBA T JFFICE, VIA MADADENI POLICE STATION V SETTLEMENT, TURN RIGHT KEYWAY F IOCEED STRAIGHT VIA ENGINE GARAGI HICLE TESTING ENTER HARDWICK STR IGHT, TURN LEFT KINGS HOTEL ENTER	AKHULUKHULU SUPERMARKET, TURN LEFT AT THE CORNER PROCEED STRAIGHT, TURN 7, VIA EYAKHO SHOPPING COMPLEX PROCEED STRAIGHT VIA EKHAMDUZE STORE, TURN GHT AT EKHAMDUZELIQUOR STORE ENTER L SECTION PROCEED, STRAIGHT TURN RIGHT, AT AND SECTION 6, TURN LEFT PROCEED STRAIGHT, VIA AMAZULU HIGH SCHOOL, TURN LEFT ROAD BETWEEN MADADENI HOSPITAL AND SECTION 6, TURN LEFT AT ZENZELE SHOPPING I HOSPITAL, PROCEED STRAIGHT TURN RIGHT ENTER ROAD SECTION 5 AND OPEN VELD, VIA ECHNOLOGY CENTRE PROCEED STRAIGHT TURN LEFT, VIA AMAJUBA COLLEGE, VIA I PROCEED STRAIGHT ACROSS ROBOT, TURN RIGHT ON P483 ROAD, TO NEWCASTLE, VIA I PROCEED STRAIGHT ACROSS ROBOT, TURN RIGHT ON P483 ROAD, TO NEWCASTLE, VIA I PROCEED STRAIGHT ACROSS A WAY STOP TURN RIGHT AT ROBOT INTO FARADAY STREET, EET, TURN OR PROCEED STRAIGHT, VIA VLAM CRESCENT TURN RIGHT AT HARDWICK STREET HARDING STREET PROCEED STRAIGHT, TURN LEFT. ALLEN STREET PROCEED STRAIGHT, I'RTREKKER STREET PROCEED STRAIGHT TERMINUS ENTER APPROVED NEWCASTLE TAXI
12.44	FROM KWABEST AND 5), VIA WAL MAGISTRATES ( RALWAY STATI STATION/NEWC, STREET ENTER (ISCOR PTY LTD TURN RIGHT AT RIGHT PROCEEI TURN RIGHT TO TURN LEFT ENT ENTER NEWCAS	L TO WALL SHOP, VIA SURGERY, VIA E, DFFICE, VIA POLICE STATION, TURN RIG DN, VIA KARBOCHEM, TURN LEFT OR EI ASTLE HIGH SCHOOL, TURN LEFT AT KI APPROVED NEWCASTLE TAXI RANK. RI ), TURN OFF. TURN LEFT AT EMATSHEN T-JUNCTION, TURN LEFT AT ROBOT BE D ON ROAD, VIA SECTION 5, AMAJUBA ( INGAGANE INTERSECTION. AT KEWWA ER ROAD 11 AND TURN RIGHT INTO ALL	, VIA EGESINI, RIGHT AT ROAD INTERSECTION, RIGHT AT ZENZELE T-JUNCTION (BETWEEN 4 INCWADINI, VIA MAZIBUYE TESTING STATION, LEFT OF RIGHT VIA AMAJUBA COLLEGE, VIA HT AT INGAGANE INTERSECTION AND ROBOT. AT KEYWAY MOORS PROCEED STRAIGHT VIA TTER N11 ROAD, TURN RIGHT AT ALLEN STREET, VIA ARBOR PARK, POLICE RKLAND STREET, TURN RIGHT AT ALLEN STREET, VIA ARBOR PARK, POLICE RKLAND STREET, TURN RIGHT AT ALLEN STREET, VIA ARBOR PARK, POLICE RKLAND STREET, TURN RIGHT AT ALLEN STREET, VIA ARBOR PARK, POLICE RKLAND STREET, TURN RIGHT AT ALLEN STREET, VIA ARBOR PARK, POLICE RKLAND STREET, TURN RIGHT AT ALDEN STREET PROCEED ACROSS TERMINUS STURN WITH SAME ROUTE TO MADADENI TOWNSHIP OR FROM BESTER STOP T-DISJUNCTION II AMHLOPHE PROCEED STRAIGHT VIA OLD KZT DEPOT, VIA WORLD OF PRAISE CHURCH, ER WHOLESALE, ENTER ROAD BETWEEN SECTION 2 EAST AND SECTION 5 WEST, TURN OLLEGE, MAGISTRATES OFFICE AND POLICE STATION PROCEED TO INGAGANE T-JUNCTION, Y MOTORS (MATUKUSA) ROBOT PROCEED STRAIGHT VIA RAILWAY STATION KARBOCHEM, EN STREET TO NEWCASTLE. VIA ARBOR PARK TOWN HOUSES, PROCEED ON ALLEN STREET TURN RIGHT AT VOORTREKKER STREET PROCEED ACROSS TERMINUS STREET ENTER
12.45	FROM KWAHOFI RIVERSIDE HOU SECTION 1 RANN PROCEED STRA STATION MADAI NEW TOWNSHIF AND TURN RIGH LEFT AT KIRKLA SAME ROUTE TT TEXTILE INDUST RIGHT AT ROBO PROCEED STRA STREET, TURN F	SING AT FOUR WAY STOP PROCEED S' <pre>K PROCEED STRAIGHT TURN LEFT AT K IGHT TURN RIGHT AT EMBONGOLWENI DENI AT ROBOT TURN RIGHT TO INGAG &gt; AT KEYWAY MOTORS (MASTUKUSA) R IT INTO ALLEN STREET TO NEWCASTLE ND STREET, TURN RIGHT AT VOORTREI D MADADENI TOWNSHIP. TURN RIGHT A 'RIES AND HEAVY ENGINEERING INDUS T VIA KARDBRO TESTING STATION, TUP IGHT, TURN RIGHT AT BP GARAGE AND</pre>	N TO MADADENI TOWNSHIP HOUSING AND THE RIVERSIDE PROCEED STRAIGHT ON ROAD BETWEEN SECTION 3 AND RAIGHT VIA METHODIST CHURCH VIA SECTION 1 CLINIC AND TAXI RANK, TURN RIGHT AT WAMAVUSO CORNER HOUSE PROCEED STRAIGHT TURN LEFT AT LUTHERAN CHURCH CHURCH, VIA BP GARAGE VIA AMAJUBA DISTRICT OFFICE IKHWEZI SECTION AND VIA SAPS ANE INTERSECTION, TURN RIGHT AT THE ROBOT CROSSING INGAGANE RIVER VIA MATUKUSA DBOT PROCEED STRAIGHT VIA RAILWAY STATION KARBOCHEM, TURN LEFT ENTER ROAD N11 ,VIA ARBOR PARK TOWN HOUSES, PROCEED ON ALLEN STREET ENTER NEWCASTLE, TURN KERE STREET PROCEED STRAIGHT ACROSS STERMINUS STREET TAXI RANK RETURN WITH I KEYWAY MOTORS ROBOT INTO ALBERT WESSWLS ROAD VIA EMABHODINI(NEWCASLE TRY), PROCEED STRAIGHT ENGEN GARAGE VIA FOUR WAY STOP PROCEED STRAIGHT, TURN NIGHT ENTER HARDWICK STREET, TURN LEFT AT KINGS HOTEL INTO HARDING STREET BRADROWS FURTHERS, INTO ALLEN STREET PROCEED STRAIGHT, TURN CEED STRAIGHT ACROSS TERMINUS STREET AXIGHT ARDING STREET BRADROWS FURTHERS, INTO ALLEN STREET PROCEED STRAIGHT, TURN LEFT AT KIRKLANDS CEED STRAIGHT ACROSS TERMINUS STREET AND ALLEN ARDING STREAT
12.46	FROM KWADAN PRIMARY SCHO VIA ISCOR HOST PROCEED STRA MASONDEZA. AL CLINIC, TURN RI SECTION 1 TAXI	OL, PROCEED ACROSS THEKU RIVIA M/ TEL (INGQAYI HOSTEL) PROCEED STRA IGHT TURN LEFT SHOPRITE CHECKERS TERNAIVE ROUTE FROM KWAMDLALO GHT AT ROAD INTERSECTION PROCEE RANK VIA EKHUZANI, VIA EMBONGOLW CEED STRAIGHT ENTER MAGISTRATE J	ASONDEZA) TO MADADENI ROAD D1335, VIA ZUKA TRUST FARM, TURN LEFT JOBSTOWN SCHOOL AND ISIKHALISEZWE S. ISIKRAAL PROCEED STRAIGHT, ENTER SECTION MADADENI, TURN RIGHT AT ISCOR HOSTEL, GHT TURN LEFT AT EMATSHENI AMHLOPHE, TURN RIGHT AT CORNER HOUSE KWAMDLALOSE I ENTER CHECKERS APPROVED TAXI RANK OFF-LOAD AND RETURN WITH SAME ROUTE TO SE CORNER HOUSE PROCEED STRAIGHT VIA CHECKERS SHOPPING CENTER, VIA SECTION 3 D STRAIGHT VIA KWASIBALI TURN LEFT AT METHODIST CHURCH PROCEED STRAIGHT VIA 'ENI, VIA BP GARAGE, VIA IKHWEZI SECTION, VIA MADADENI POLICE STATION AT THE ROBOT IND WELFARE OFFICE PARKING AND LOAD / OFFLOAD. RETURN THE SAME ROUTE TO
12.47	2202BR2202BR0 FROM NEWCAS AND TURN RIGH ALTERNATIVE. FROM NEWCAS HOSPITAL NEW VILLAGE RETUR INGAGANE ROA PROCEED STRA	0057621 - MADADENI TO MADADENI (SIE TLE TAXI RANK, TURN LEFT INTO TERM IT AT ALLEN STREET. TLE TAXI RANK, TURN RIGHT AT TERMI CASTLE PRISON TURN RIGHT INTO ALLI N SAME ROUTE ACROSS N11, LEFT INT D, TURN LEFT TO KILBARCHEN GOLF C	IHASHA KILBARCHAN) INUS STREET, TURN RIGHT AT VOORTREKKER STREET, TURN LEFT AT KIRKLAND STREET, NUS STREET, TURN LEFT AT SUTHERLAND STREET, TURN LEFT AT HOSPITAL VIA PROVINCIAL IN STREET, PROCEED TURN RIGHT INTON'I 1 LADYSMITH ROAD, TURN RIGHT TO INDIAN O KILBARCHEN VILLAGE, TURN LEFT AT 4TH AVENUE RETURN SAME ROUTE TURN LEFT INTO LUB RETURN SAME ROUTE TURN LEFT, AT BUTHELEZI STREET VIA OLD POWERSTATION. I LEFT INTO INGAGANE CLUB INTO 3RD AVENUE AT INGAGANE TOWNSHIP OFFICE RETURN
12.48	STREET, PROCE HOSPITAL STRE ROAD TO MADA PROCEED STRA APPROVED TAX 2202BR2202BR0 FROM MADADEN MADADENI SHO	EED STRAIGHT TURN LEFT AT SUTHERL ET PROCEED STRAIGHT TURN RIGHT A DENI, OSIZWENI AND UTRECHT, TURN R IGHT ENTER VEZIBUHLE SETTLEMENT I RANK. ALTERNATIVE TO ROUTE 11TUF 0057631 - MADADENI TO ALL SECTIONS NI SHOPRITE SHOPPING CENTRE TO AL PRITE SHOPPING CENTRE.	DSS TERMINUS STREET, TURN LEFT AT VOORTREKKER STREET, TURN RIGHT AT KIRKLAND AND STREET VIA PICK N PAY SHOPPING CENTER VIA TECHNIKON SA. TURN LEFT AT LLEN STREET VIA ARBOR PARK SUBURB, TURN LEFT ENTER N11 TURN RIGHT INTO P483 RIGHT KARBOCHEM VIA KARBOCHEM PROCEED STRAIGHT VIA ROY POINT CEMETERY, KNOWN AS EMPONGPONGWENI) RETURN WITH THE SAME ROUTE TO NEWCASTLE IN RIGHT TO BALLANGEIGCH AND RETURN AND TURN LEFT TO VEZIBUHLE.
12.49	FROM MADADEN	0057667 - CHARTER SERVICE NI TAXI OWNERS RANK TO POINT WITHI OR SETTING DOWN OF PASSENGERS E	



12.51 2202BB7203BE10058246 - MADADENI TO OWAQWA

2202017/2030E10030240 - MADDEIN TO GWAQWA FROM NEWCASTLE TAXI RANK EXIT WITH VORTREKKER AND TURN LEFT 34 KIRKLAND STREET AND TURN LEFT TO 31 ALLEN STREET AND TURN LEFT TO MEMEL ROAD R34 AND TURN LEFT ON THE GRAVEL ROAD R722 AND TURN RIGHT R N5 AND TURN RIGHT TO MAPOI STREET AND LEFT TO QWAQWA TAXI RANK AND RETURN USING THE SAME ROUTE. 12.52 2207GY2202DH10047662 - NQUTHU TO LADYSMITH

FROM NQUTHU TAXI RANK, INTO AND ALONG P36/1 (R68), LEFT INTO R33 TO DUNDEE, PASSING THROUGH DUNDEE ALONG VICTORIA STREET, INTO KAREL LANDMAN STREET, JOINING R68 AND PROCEED ALONG R68, BYPASSING GLENCOE, LEFT INTO ALONG N11-2 TO LADYSMITH. AT THE FIRST ROBOT, TURN LEFT INTO ILLING ROAD, AND PROCEEDS TO ILLING ROAD TAXI RANK AND RETURN ALONG THE FORWARDS ROUTE IN REVERSE

12.53 K2NPR32000882OL98657 - MADADENI TO NEWCASTLE MALL

FROM MADADENI TOWNSHIP IN SECTION 7 ALONG BHUNGANE ROAD PROCEED TO MBALENHLE TRADING STORE, AND RETURN ALONG BHUNGANE STREET, RIGHT TO MP 1, PICK AND DROP, RIGHT TO MP1 STREET, PICK AND DROP, LEFT TO UNNAMED STREET, PICK UP PASSENGERS, RIGHT TO MM1 STREET, PICK UP PASSENGERS, RIGHT TO MAD 9 (NKOSI MMJ NGUBANE), PICK UP PASSENGERS, RIGHT TO UNNAMED STREET PICK UP PASSENGERS, RIGHT TO UNNAMED STREET, PICK UP PASSENGERS, LEFT TO MR15 STREET, PICK UP PASSENGERS, RIGHT TO APARINCE MANGOSUTHU BUTHELEZI ROAD, LEFT TO PRINCE SHINGANGE ROAD, PICK UP PASSENGERS, RIGHT TO NKOSI BHAMBATHA ROAD, LEFT TO DR. F MDLALOSE STREET, LEFT TO AMAJUBA ROAD, PASS BP PETROL STATION, PASS AMAJUBA DISTRICT MUNICIPALITY OFFICES, RIGHT TO DR. MANDELA ROAD, RIGHT TO P483, PASS KWAMATHUKUZA, PICK AND DROP, LEFT TO N11, RIGHT TO ALLEN STREET, LEFT TO OAK STREET, LEFT TO NEWCASSI E MAIL MAY PAND BETURINON THE SAME BOUTE TO MADDENI NEWCASFLE MALL RAXI RANK AND RETURN ON THE SAME ROUTE TO MADADENI.

KZPRERC2813641 - NEWCASTLE TO GERMISTON FROM NEWCASTLE TAXI RANK EXIT WITH VOORTREKKER STREET PROCEED STRAIGHT AND TURN LEFT TO 34 KIRKLAND STREET AND TURN LEFT TO 31 ALLEN STREET, PROCEED STRAIGHT AND TURN LEFT OR OFF RAMP LEFT JOINING N11, PROCEED STRAIGHT AND JOIN MANDELA DRIVE, TURN LEFT TO ADELAIDE TAMBO STREET PROCEED STRAIGHT, TURN RIGHT TO JOIN GOVAN MBEKI DRIVE (R23) HEIDELBURG PROCEED STRAIGHT, TURN RIGHT JOINING N3, PROCEED STRAIGHT, OFF RAMP JOINING N2 HIGHWAY PROCEED STRAIGHT AND JOIN REFINERY ROAD, PROCEED STRAIGHT TO JACK STREET AND TURN RIGHT TO HIGH ROAD, LEFT TO PLANTATION STREET, PROCEED STRAIGHT TO GERMISTON TAXI RANK AND RETURN SAME 12.54 TURN ROUTE ALTERNATIVE ROUTE

FROM NEWCASTLE TAXI RANK EXIT WITH VOORTREKKER STREET, PROCEED STRAIGHT AND TURN LEFT TO 34 KIRKLAND STREET AND TURN LEFT TO 31 ALLEN STREET PROCEED STRAIGHT AND TURN LEFT TO R34, AT T-JUNCTION TURN RIGHT TO R103 AND PROCEED STRAIGHT, AT 4 WAY STOP TURN LEFT TO R26 PROCEED STRAIGHT AND TURN RIGHT JOINING N3 PROCEED STRAIGHT AND OFF RAMP LEFT JOINING N2 HIGHWAY, PROCEED STRAIGHT AND JOIN REFINERY ROAD, PROCEED STRAIGHT TO JACK STREET AND TURN RIGHT TO HIGH ROAD, TURN LEFT TO PLANTATION STREET, DROGETE AND TO NOT THE AND THE NEW YORK AND REFINED AND REFINED AND REFINED AND REFINED AND REFINED AND REFINED AND REFINED AND REFINED AND REFINED AND REFINED AND REFINED AND REFINED AND REFINED AND REFINED AND REFINED AND REFINED AND REFINED AND REFINED AND REFINED AND REFINED AND REFINED AND REFINED AND REFINED AND REFINED AND REFINED AND REFINED AND REFINED AND REFINED AND REFINED AND REFINED AND REFINED AND REFINED AND REFINED AND REFINED AND REFINED AND REFINED AND REFINED AND REFINED AND REFINED AND REFINED AND REFINED AND REFINED AND REFINED AND REFINED AND REFINED AND REFINED AND REFINED AND REFINED AND REFINED AND REFINED AND REFINED AND REFINED AND REFINED AND REFINED AND REFINED AND REFINED AND REFINED AND REFINED AND REFINED AND REFINED AND REFINED AND REFINED AND REFINED AND REFINED AND REFINED AND REFINED AND REFINED AND REFINED AND REFINED AND REFINED AND REFINED AND REFINED AND REFINED AND REFINED AND REFINED AND REFINED AND REFINED AND REFINED AND REFINED AND REFINED AND REFINED AND REFINED AND REFINED AND REFINED AND REFINED AND REFINED AND REFINED AND REFINED AND REFINED AND REFINED AND REFINED AND REFINED AND REFINED AND REFINED AND REFINED AND REFINED AND REFINED AND REFINED AND REFINED AND REFINED AND REFINED AND REFINED AND REFINED AND REFINED AND REFINED AND REFINED AND REFINED AND REFINED AND REFINED AND REFINED AND REFINED AND REFINED AND REFINED AND REFINED AND REFINED AND REFINED AND REFINED AND REFINED AND REFINED AND REFINED AND REFINED AND REFINED AND REFINED AND REFINED AND REFINED AND REFINED AND REFINED AND REFINED AND REFINED AND REFINED AND REFINED AND REFINED AND REFINED AND REFINED AND REFINED AND REFINE PROCEED STRAIGHT TO GERMISTON TAXI RANK AND RETURN SAME ROUTE

		<b>transport</b> Department: Transport Province of KwaZulu-Natal		GAZETTE LGKZNG47-2023-FEB REGION: ALL		
1)	Application Nun	nber: APP0150874	2)	Gazette Number: LGKZNG47-2023-FEB		
3)	Applicant: MB G ID NO. 77090352 Association: QC		4)	Applicant Address: QOLOQOLO TRIBAL AUTHORITY MAGWAZA AREA UMZINTO 4200		
5)	Existing Licence ID NO. NOT APP	e Holder: NOT APPLICABLE PLICABLE	6)	Existing Licence Holder Address: NOT APPLICABLE		
7)	Type of applicat	ion: NEW OPERATING LICENCE	8)	Operating Licence Number: NOTAVAILABLE		
9)	Vehicle Type: M	INIBUS	10)	1 X 15 (SEATED) + 0 (STANDING)		
11)	Region: UGU-O	GWINI				
12.1	22066V2206LS10	0056319 - UMZINTO TO QOLOQOLO				
	FROM APPROVE	ED TAXI RANK LOAD AND PROCEED WITH P197	AND PROCEED WITH	P75 TO QOLOQOLO LOCATION.		
12.2	22067A2206LS10	0056323 - PORT SHEPSTONE TO QOLOQOLO				
	FROM APPROVE	ED TAXI RANK LOAD AND PROCEED WITH R102	PROCEED SPOFU R	OAD TO LELLAS DRIFT 5 TO QOLOQOLO LOCATION.		
12.3	2206LS22066V10	0056333 - NOMOYI TO UMZINTO				
	FROM APPROVE	ED TAXI RANK LOAD AND PROCEED WITH D955	TO LELLOS DRIFT 5	PROCEED WITH D955 TO HELLOS TO UMZINTO TAXI RANK.		
12.4	2206LS2206LS00	0056318 - EMADUNGENI TO DURBAN.				
	TAXI RANK DRO	P OFF ONLY PROCEED WITH P22 PROCEED W JGH JOYNER ROAD PROCEED WITH M35 DROI	ITH P23 ROAD VIA SC P OFF ONLY PROCEE	TH ROAD P75 PICK UP PROCEED WITH ROAD P197 VIA UMZINTO OTBURGH DROP OFF ONLY PROCEED WITH N2 FREEWAY VIA D WITH M35 DROP OFF ONLY PROCEED WITH PROSPECTON ROAD RBAN RANK DROP OFF AND LOAD BACK TO EMADUNGENI.		
12.5	2206LS2206LS00	0056320 - DURBAN TO QOLOQOLO.				
	FROM APPROVE LOCATION.	E TAXI RANK LOAD AND PROCEED WITH M4 PR	OCEED WITH N2 SOU	JTH AND PROCEED WITH P197 TO P75 AND QOLOQOLO GET TO		
12.6	2206LS2206LS00	0056322 - TURTON TO QOLOQOLO.				
			ROAD PROCEED WIT	TH LELLOS DRIFT 5 TO QOLOQOLO LOCATION.		
12.7	FROM APPROVE	)056324 - DURBAN TO NOMOYI ED TAXI RANK LOAD AN PROCEED N2 SOUTH A LELLOS DRIFT 5 TO D955 TO NOMOYI LOCATIO		M4 PROCEED N2 SOUTH AND PROCEED WITH P197 TO P75 AND		
12.8	2206LS2206LS00	0056325 - DURBAN TO EMADUNGENI				
		ROAD TO MADUNGENI AREA.	ROCEED WITH N2 SC	OUTH PROCEED WITH P197 TO P75 PROCEED WITH UMGAI ROAD		
12.9	2206LS2206LS00	0056328 - DADENI TO DURBAN				
	DURBAN TO WA	RWICK AVENUE.	PROCEED LELLOS D	RIFT TO P75 PROCEED WITH N2 NORTH PROCEED WITH M4		
12.10	2206LS2206LS00	0056329 - HYMAN TO TURTON				
12.11		ED TAXI LOAD PROCEED WITH LELLOS DRIFT 5 2056330 - LELLOS DRIFT TO TURTON	PROCEEWD WITH SI	POFU ROAD TO TURTON LOCATION.		
	FROM APPROVE	ED TAXI RANK LOAD PROCEED WITH LELLOS D	RIFT 5 TO SPOFU RO	AD PROCEED TO TURTON LOCATION.		
12.12	FROM APPROVE		IFT 5 PROCEED WITH	D955 BHOBHWENI LOATION PROCEED TO R102 PROCEED WITH		
12.13	N2 FREEWAY PROCEED WITH M4 TO WARWICK TAXI RANK. 2206LS2206LS00056332 - EMADUNGENI TO UMGOHA					
	FROM APPROVE	ED TAXI RANK LOAD AND PROCEED WITH MAD	UNGENI ROAD PROC	EED WITH P75 TO P197 PROCEED TO UMHOHA TAXI RANK.		
12.14	2206LS2206SH10	0056326 - QOLOQOLO TO SCOTTBURGH				
	FROM APPROVED TAXI RANK LOAD PROCEED WITH P75 PICK UP PROCEED WITH P197VIA UMZINTO PROCEED WITH P22 TO P23 TO SCOTTBURGH TAXI RANK.					
12.15	2206SH2206LS10	0056327 - SCOTTBURGH TO QOLOQOLO				
L	-	ED TAXI TRANK LOAD PROCEED WITH P23 TO F	P22 PROCEED WITH F	P197 TO P75 TO QOLOQOLO LOACTION.		
12.16	2209WC22066V1	0055990 - QOLOQOLO TO UMZINTO.				
12.17		FROM QOLOQOLO TAXI RANK PICK UP AND PROCEED WITH ROAD P75 JOINING UMZINTO TAXI RANK DIRECT AND RETURN. 2209WC22067A10055993 - QOLOQOLO TO PORT SHEPSTONE				
		FROM QOLOQOLO PROCEED WITH P75 PICK AND PROCEED WITH LELLOS DRIFT 5 PICK UP AND PROCEED WITH SPOFU ROAD PICK UP AND PROCEED WITH R102 DIRECT TO PORT SHEPSTONE RANK AND LOAD BACK TO QOLOQOLO.				



# transport Department:

Department: Transport **Province of KwaZulu-Natal** 

#### GAZETTE LGKZNG47-2023-FEB

**REGION: ALL** 

	FROM QOLOQOLO TAXI RANK PICK UP AND PROCEED WITH P197 ROAD, FROM P19 TO N2 FREEWAY PROCEEDING TO DURBAN JOYNER ROAD DROP OFF ONLY PROCEED TO M35 ROAD DROP OFF ONLY PROCEED WITH PROSPECTON ROAD JOINING OLD MAIN ROAD ISIPINGO JOINING M35 DROP OFF ONLY PROCEED TO R102 DROP OFF ONLY PROCEED WITH HIMALAYA ROAD DROP OFF ONLY PROCEED TO M4 FREEWAY TO DURBAN RANK IN WARWICK AVENUE AND RETURN USING M4 FREEWAY BACK TO N2 DIRECT AND RETURN TO KWA QOLOQOLO.
12.19	2209WC2206LS00055995 - NOMOYI TO DURBAN
	FROM NOMOYI /SNAGQU PICK UP AND PROCEED WITH D955 ROAD PICK UP PROCEED WITH LELLOS DRIFT 5 PICK UP A PROCEED WITH ROAD P75 PICK UP AND PROCEED WITH ROAD P197 INTO UMZINTO TAXI RANK, DROP OFF ONLY WITH ROAD P22 JOIN P23 ROAD INTO SCOTTBURGH TAXI RANK DROP OFF ONLY PROCEED WITH N2 FREEWAY INTO ISIPINGO DROP OFF ONLY, PROCEED WITH JOYNER ROADE DROP OFF ONLY PROCEED WITH M35 DROP OFF ONLY, CROSS PROSPECTON ROAD WITH RANA ROAD DROP OFF ONLY PROCEED WITH M35 DROP OFF ONLY CROSS PROSPECTON ROAD WITH RANA ROAD DROP OFF ONLY PROCEED.
12.20	2209WC2209WC00055992 - QOLOQOLO TO TURTON
	FROM QOLOQOLO PROCEED WITH P75 PICK UP AND PROCEED WITH LELLOS DRIFT 5 PICK UP PROCEED WITH SPOFU ROAD PICK UP AND PROCEED TO TURTON RANK AND LOAD BACK TO QOLOQOLO.
	·

		transport		0475775	
		transport		GAZETTE	
Sh		Department: Transport		LGKZNG47-2023-FEB	
	AND AND AND A	Province of KwaZulu-Natal		REGION: ALL	
1)	Application Num	<b>iber:</b> APP0150876	2)	Gazette Number: LGKZNG47-2023-FEB	
	Applicant: RP SI		4)	Applicant Address: TEHUIS BLOCK 13	
		DLOQOLO TAXI ASSOCIATION		ROOM 10	
				MANGOSUTHU HIGHWAY	
5)	Existing Licence	e Holder: NOT APPLICABLE	6)	4066 Existing Licence Holder Address:	
	ID NO. NOT APP		0)	NOT APPLICABLE	
1			8)	Operating Licence Number: NOTAVAILABLE	
.,	Vehicle Type: M Region: UGU-O0		10)	1 X 15 (SEATED) + 0 (STANDING)	
12.1		0056319 - UMZINTO TO QOLOQOLO			
		ED TAXI RANK LOAD AND PROCEED WITH P197 AND PROC	EED WITH	P75 TO QOLOQOLO LOCATION.	
12.2		0056323 - PORT SHEPSTONE TO QOLOQOLO			
	FROM APPROVE	ED TAXI RANK LOAD AND PROCEED WITH R102 PROCEED	SPOFU R	DAD TO LELLAS DRIFT 5 TO QOLOQOLO LOCATION.	
12.3	2206LS22066V10	056333 - NOMOYI TO UMZINTO			
			DRIFT 5	PROCEED WITH D955 TO HELLOS TO UMZINTO TAXI RANK.	
12.4		1056318 - EMADUNGENI TO DURBAN.			
	TAXI RANK DRO	P OFF ONLY PROCEED WITH P22 PROCEED WITH P23 RO/	AD VIA SC	TH ROAD P75 PICK UP PROCEED WITH ROAD P197 VIA UMZINTO OTBURGH DROP OFF ONLY PROCEED WITH N2 FREEWAY VIA	
				D WITH M35 DROP OFF ONLY PROCEED WITH PROSPECTON ROAD RBAN RANK DROP OFF AND LOAD BACK TO EMADUNGENI.	
12.5	2206LS2206LS00	056320 - DURBAN TO QOLOQOLO.			
	FROM APPROVE	TAXI RANK LOAD AND PROCEED WITH M4 PROCEED WIT	H N2 SOU	TH AND PROCEED WITH P197 TO P75 AND QOLOQOLO GET TO	
12.6	2206LS2206LS00	056322 - TURTON TO QOLOQOLO.			
		D TAXI RANK LOAD AND PROCEED TO SPOFU ROAD PRO	CEED WIT	H LELLOS DRIFT 5 TO QOLOQOLO LOCATION.	
12.7		056324 - DURBAN TO NOMOYI			
		ED TAXI RANK LOAD AN PROCEED N2 SOUTH AND PROCEI LELLOS DRIFT 5 TO D955 TO NOMOYI LOCATION.	ED WITH N	//4 PROCEED N2 SOUTH AND PROCEED WITH P197 TO P75 AND	
12.8	2206LS2206LS00	056325 - DURBAN TO EMADUNGENI			
		ED TAXI RANK LOAD AND PROCEED WITH M4 PROCEED W ROAD TO MADUNGENI AREA.	ITH N2 SC	UTH PROCEED WITH P197 TO P75 PROCEED WITH UMGAI ROAD	
12.9	2206LS2206LS00	056328 - DADENI TO DURBAN			
	FROM APPROVE		LELLOS D	RIFT TO P75 PROCEED WITH N2 NORTH PROCEED WITH M4	
12.10		NVICK AVENUE. 1056329 - HYMAN TO TURTON			
	FROM APPROVE	D TAXI LOAD PROCEED WITH LELLOS DRIFT 5 PROCEEW	D WITH SI	POFU ROAD TO TURTON LOCATION.	
12.11	2206LS2206LS00	056330 - LELLOS DRIFT TO TURTON			
		D TAXI RANK LOAD PROCEED WITH LELLOS DRIFT 5 TO S	POFU RO	AD PROCEED TO TURTON LOCATION.	
12.12		056331 - LELLOS DRIFT TO DURBAN			
		ED TAXI RANK AND PROCEED EITH LELLOS DRIFT 5 PROCI ROCEED WITH M4 TO WARWICK TAXI RANK.	EED WITH	D955 BHOBHWENI LOATION PROCEED TO R102 PROCEED WITH	
12.13	2206LS2206LS00056332 - EMADUNGENI TO UMGOHA				
10.11	FROM APPROVED TAXI RANK LOAD AND PROCEED WITH MADUNGENI ROAD PROCEED WITH P75 TO P197 PROCEED TO UMHOHA TAXI RANK.				
12.14					
	FROM APPROVE TAXI RANK.	D TAXI HANK LOAD PHOCEED WITH P75 PICK UP PROCEE		197VIA UMZINTO PROCEED WITH P22 TO P23 TO SCOTTBURGH	
12.15	2206SH2206LS10	0056327 - SCOTTBURGH TO QOLOQOLO			
10.10		ED TAXI TRANK LOAD PROCEED WITH P23 TO P22 PROCEE	ED WITH F	197 TO P75 TO QOLOQOLO LOACTION.	
12.16					
12.17		LO TAXI RANK PICK UP AND PROCEED WITH ROAD P75 JO 0055993 - QOLOQOLO TO PORT SHEPSTONE	INING UM	ZINTO TAXI HANK DIRECT AND RETURN.	
		LO PROCEED WITH P75 PICK AND PROCEED WITH LELLOS	DRIFT 5	PICK UP AND PROCEED WITH SPOFU ROAD PICK UP AND	
	PROCEED WITH R102 DIRECT TO PORT SHEPSTONE RANK AND LOAD BACK TO QOLOQOLO.				



Transport Province of KwaZulu-Natal

#### GAZETTE LGKZNG47-2023-FEB

**REGION: ALL** 

2209WC2206LS00055991 - QOLOQOLO TO DURBAN.
FROM QOLOQOLO TAXI RANK PICK UP AND PROCEED WITH P197 ROAD, FROM P19 TO N2 FREEWAY PROCEEDING TO DURBAN JOYNER ROAD DROP OFF ONLY PROCEED TO M35 ROAD DROP OFF ONLY PROCEED WITH PROSPECTON ROAD JOINING OLD MAIN ROAD ISIPINGO JOINING M35 DROP OFF ONLY PROCEED TO R102 DROP OFF ONLY PROCEED WITH HIMALAYA ROAD DROP OFF ONLY PROCEED TO M4 FREEWAY TO DURBAN RANK IN WARWICK AVENUE AND RETURN USING M4 FREEWAY BACK TO N2 DIRECT AND RETURN TO KWA QOLOQOLO.
2209WC2206LS00055995 - NOMOYI TO DURBAN
FROM NOMOYI /SNAGQU PICK UP AND PROCEED WITH D955 ROAD PICK UP PROCEED WITH LELLOS DRIFT 5 PICK UP A PROCEED WITH ROAD P75 PICK UP AND PROCEED WITH ROAD P197 INTO UMZINTO TAXI RANK, DROP OFF ONLY WITH ROAD P22 JOIN P23 ROAD INTO SCOTTBURGH TAXI RANK DROP OFF ONLY PROCEED WITH N2 FREEWAY INTO ISIPINGO DROP OFF ONLY, PROCEED WITH JOYNER ROADE DROP OFF ONLY PROCEED WITH M35 DROP OFF ONLY. CROSS PROSPECTON ROAD WITH RANA ROAD DROP OFF ONLY PROCEED WITH M35 DROP OFF ONLY CROSS PROSPECTON ROAD WITH RANA ROAD DROP OFF ONLY PROCEED.
2209WC2209WC00055992 - QOLOQOLO TO TURTON
FROM QOLOQOLO PROCEED WITH P75 PICK UP AND PROCEED WITH LELLOS DRIFT 5 PICK UP PROCEED WITH SPOFU ROAD PICK UP AND PROCEED TO TURTON RANK AND LOAD BACK TO QOLOQOLO.

		<b>transport</b> Department: Transport Province of KwaZulu-Natal		GAZETTE LGKZNG47-2023-FEB REGION: ALL	
1)	Application Nur	nber: APP0150879	2)	Gazette Number: LGKZNG47-2023-FEB	
3)	Applicant: TV M ID NO. 60100407 Association: ZA		4)	Applicant Address: P O BOX 800 PAULPIETERSBURG KWAZULU-NATAL 3180	
5)	Existing Licence ID NO. NOT APP	e Holder: NOT APPLICABLE PLICABLE	6)	Existing Licence Holder Address: NOT APPLICABLE	
7)	Type of applicat	ion: NEW OPERATING LICENCE	8)	Operating Licence Number: LGKZN0303000856	
9)	Vehicle Type: M		10)	1 X 15 (SEATED) + 0 (STANDING)	
11) 12.1	Region: UTHUK	ELA 0052995 - LUNERBURG TO PAULPIETERSBURG			
	FROM APPROVE TO MIDDLE STR	ED TAXI RANK AT LUNERBURG TO APPROVED TAXI IN PAL EET, TURN LEFT STRAIGHT TO KRUGER STREET, STRAIG	JLPIETTEF HT INTO T	ISBURG FROM LUNERBURG TO JOIN MARK STREET, TURN RIGHT HE RANK, DROP AND PICK PASSENGERS.	
12.2	FROM APPROVE RIGHT TO MIDD	LE STREET, TURN LEFT STRAIGHT TO KRUGER STREET, S		PIETTERSBURG FROM LUTHILUNYE TO JOIN MARK STREET, TURN INTO THE RANK,	
12.3	FROM PAULPIE STREET, JOIN R PASSENGERS, S	33, STRAIGHT ON WITH R33, TURN RIGHT TO R34, PASS C	SIZWENI,	BERT STREET, TURN RIGHT TO KERK STREET, TURN LEFT TO HIGH AND DROP PASSENGERS, PASS MADADENI AND DROP TREET AND TURN RIGHT WITH ALLEN STREET, STRAIGHT TO	
12.4	FROM PAULPIE LEFT TO HIGH S PASSENGERS, I STRAIGHT INTO PASSENGERS, I AND R102, PAS	TREET TO JOIN R33, PASS STILWATER, STRAIGHT INTO R PASS TUGELA FERRY TAXI RANK AND DROP PASSENGER: THE RANK AND DROP PASSENGERS PASS COLENSO STF PASS PIETERMARITZBURG AND DROP PASSENGERS, PAS	33 TO DU S, PASS C REET INTC S MARIAN	SHT TO JOUBERT STREET, TURN RIGHT TO KERK STREET, TURN NDEE, TURN RIGHT INTO R33, PASS POMEROY AND DROP OLENSO ROAD INTO R74, TURN LEFT R33 INTO COKEY STREET, R74, TURN LEFT R33, THROUGH TO NEW HANOVER AND DROP HILL TOLL PLAZA, INTO N3, STRAIGHT TO DURBAN PASS N3 OR M4 IGENI ROAD, INTO R102, STRAIGHT INTO FYNN STREET, THROUGH	
12.5	FROM PAULPIE R33, PIET RETIE PASSENGERS, I TURN LEFT INTO STREET, RIGHT INTO DANWAL S VOORTREKKER ROAD AND GO S TO SPRINGS TA THE R29, TURN TURN RIGHT TO DAGERHAM RO. PASSENGERS, I TO BOKSBURG GERMISTON TA LEFT INTO THE	F TAXI RANK AND DROP PASSENGERS, TURN TO N2 FROU v2 FROM ERMELO, TURN RIGHT TO BORDER STREET, TUF JOUBERT STREET, RIGHT INTO ENNIS STREET, PASS EF INTO BETHAL AT ROAD N17, FROM BETHAL TAXI RANK AN STREET, TURN RIGHT AND TAKE THE N17 TO TRICHARD, F STREETAND USING THE N17 GO TO KINGROSS TAXI RAN STRAIGHT TO LEANDRA TAXI RANK AND DROP PASSENG XI RANK AND DROP PASSENGERS WITH THE R29 AND PA: RIGHT WITH R29, INTO PAUL KRUGER STREET AND THEN MAIN REEF ROAD, LEFT INTO THE R23 USING THE HEIDE AD, TURN LEFT TO BOLTON ROAD, TURN TO LIVERPOOL F "ROM BENONI TAXI RANK, TURN RIGHT TO BURMINGHAM TAXI RANK AND DROP PASSENGERS, STURN RIGHT TO RO RIGHT TO TAXI RANK, TURN RIGHT TO BURMINGHAM MAIN REEF ROAD, LEFT INTO THE R23 USING THE HEIDE AD, TURN LEFT TO BOLTON ROAD, TURN RIGHT TO RO RANK, DROP AND PICK PASSENGERS, FROM GERMISTI M2 TO JOHANNESBURG, GO STRAIGHT ON THE M2 TO JO FT INTO CHARLES STREET, TURN RIGHT INTO END STREET	M R33, PA RN LEFT IN MELO TA ND DROP I ROM TRIC K AND DR ERS USING SS DEVON GO STRA LBERG R0 ROAD, TUR ROAD, LE NDEBULT DN TAXI R HANNESB	ITO WEDGE WOOD LANE, TURN RIGHT INTO SLUITEN STREET, XI RANK AND DROP PASSENGERS, LEFT INTO OOSTHUIZEN PASSENGERS, GO STRAIGHT INTO SCHEEPERS STREET, RIGHT	
12.6	FROM PIENSRA	052972 - BILANYONI TO PAULPIETERSBURG. ND ROAD P271, VIA NGWANYA, TURN LEFT TO JOINR33, S ITREET RIGHT INTO TAXI RANK, PICK AND DROP PASSEN(		NTO MARK STREET, TURN LEFT INTO HIGH STREET, TURN LEFT	
12.7	FROM LUJOJWA	052976 - APPROVED TAXI RANK AT LUJOJWANA TO APPR( NA, PIENSRAND ROAD P271, TURN LEFT TO JOIN R33, STI E TAXI RANK, DROP AND PICK PASSENGERS.		I RANK IN PAULPIETTERSBURG. TO MARK STREET, TURN LEFT INTO JOUBERT STREET, TURN	
12.8	2207J92207J900	052969 - BHADENI TO PAULPIETERSBURG ND ROAD P271, TURN LEFT INTO HIGH STREET, TURN LEF	T INTO KF	RUGER STREET INTO THE TAXI RANK, PICK AND DROP	
		ND ROAD P271, TURN LEFT TO JOIN R33, STRAIGHT TO M/ RIGHT INTO THE TAXI RANK AT KRUGER STREET, DROP A		ET, TURN LEFT INTO JOUBERT STREET, TURN RIGHT INTO KERK ASSENGERS.	
12.9	2207J92207J900	052970 - MDWADLAZA TO PAULPIETERSBURG AZA INTO PIENSRAND P271,TURN LEFT TO JOIN R33, STR.			
12.10	2207J92207J900 FROM DUMBE L	052973 - DUMBE TO PAULPIETERSBURG		, TURN LEFT INTO HIGH STREET, TURN LEFT INTO KRUGER	
12.11	FROM APPROVE FROM PIENSRA	052974 - NKEMBENI TO PAULPIETERSBURG ED TAXI RANK AT NKEMBENI TO APPROVED TAXI RANK IN ND ROAD P271 TURN LEFT TO JOIN PAULPIETERSBURG F MARK STREET, TURN INTO HIGH STREET, TURN LEFT INT	ROM THO	LAKELE JOIN PIENSRAND ROAD P271, TURN LEFT TO JOIN R33,	
	STREET, TURN	RIGHT INTO THE TAXI RANK, PICK AND DROP PASSENGEF		ET, TURN INTO JOUBERT STREET, TURN RIGHT INTO KERK	
12.12	2207J92207J900052975 - LONGRIDGE TO PAULPIETERSBURG FROM APPROVED TAXI RANK AT LONGRIDGE TURN LEFT TO JOIN R33, STRAIGHT TO PAULPIETTERSBURG, TURN LEFT TO HIGH STREET, TURN RIGHT INTO KRUGER STREET, STRAIGHT INTO THE RANK, DROP AND PICK PASSENGERS				

		<b>transport</b> Department: Transport Province of KwaZulu-Nat	AI A CONTRACT AND A CONTRACT AND A CONTRACT AND A CONTRACT AND A CONTRACT AND A CONTRACT AND A CONTRACT AND A CONTRACT AND A CONTRACT AND A CONTRACT AND A CONTRACT AND A CONTRACT AND A CONTRACT AND A CONTRACT AND A CONTRACT AND A CONTRACT AND A CONTRACT AND A CONTRACT AND A CONTRACT AND A CONTRACT AND A CONTRACT AND A CONTRACT AND A CONTRACT AND A CONTRACT AND A CONTRACT AND A CONTRACT AND A CONTRACT AND A CONTRACT AND A CONTRACT AND A CONTRACT AND A CONTRACT AND A CONTRACT AND A CONTRACT AND A CONTRACT AND A CONTRACT AND A CONTRACT AND A CONTRACT AND A CONTRACT AND A CONTRACT AND A CONTRACT AND A CONTRACT AND A CONTRACT AND A CONTRACT AND A CONTRACT AND A CONTRACT AND A CONTRACT AND A CONTRACT AND A CONTRACT AND A CONTRACT AND A CONTRACT AND A CONTRACT AND A CONTRACT AND A CONTRACT AND A CONTRACT AND A CONTRACT AND A CONTRACT AND A CONTRACT AND A CONTRACT AND A CONTRACT AND A CONTRACT AND A CONTRACT AND A CONTRACT AND A CONTRACT AND A CONTRACT AND A CONTRACT AND A CONTRACT AND A CONTRACT AND A CONTRACT AND A CONTRACT AND A CONTRACT AND A CONTRACT AND A CONTRACT AND A CONTRACT AND A CONTRACT AND A CONTRACT AND A CONTRACT AND A CONTRACT AND A CONTRACT AND A CONTRACT AND A CONTRACT AND A CONTRACT AND A CONTRACT AND A CONTRACT AND A CONTRACT AND A CONTRACT AND A CONTRACT AND A CONTRACT AND A CONTRACT AND A CONTRACT AND A CONTRACT AND A CONTRACT AND A CONTRACT AND A CONTRACT AND A CONTRACT AND A CONTRACT AND A CONTRACT AND A CONTRACT AND A CONTRACT AND A CONTRACT AND A CONTRACT AND A CONTRACT AND A CONTRACT AND A CONTRACT AND A CONTRACT AND A CONTRACT AND A CONTRACT AND A CONTRACT AND A CONTRACT AND A CONTRACT AND A CONTRACT AND A CONTRACT AND A CONTRACT AND A CONTRACT AND A CONTRACT AND A CONTRACT AND A CONTRACT AND A CONTRACT AND A CONTRACT AND A CONTRACT AND A CONTRACT AND A CONTRACT AND A CONTRACT AND A CONTRACT AND A CONTRACT AND A CONTRACT AND A CONTRACT AND A CONTRACT AND A CONTRACT AND A CONTRACT AND A CONTRACT AND A CONTRACT AND A CONTRACT AND A CONTRACT AND A CONTRACT AND A CONTRACT AND A CONTRACT AND A C
12.13	2207J92207J900052977 - MANGOSUTHU TO PAULPIETERSBURG FROM MANGOSUTHU INTO PIENSRANS ROAD P271, TURN LEFT TO R33, STRAIGHT INTO MARK STREET, TURN INTO JOUBERT STREET, TURN RIGHT INTO TAXI RANK, DROP AND PICK PASSENGERS		
12.14	2207J92207J900052978 - OPHUZANE TO PAULPIETERSBURG FROM OPHUZANE, JOIN PIENSRAND ROAD P271, TURN LEFT TO JOIN R33, STRAIGHT INTO MARK STREET, TURN INTO JOUBERT STREET, TURN RIGHT INTO KERK STREET, TURN RIGHT INTO THE TAXI RANK, DROP AND PICK PASSENGERS		
12.15	2207J92207J900052979 - THOLAKELE TO PAULPIETERSBURG FROM APPROVED TAXI RANK IN THOLAKELE, JOIN PIENSRAND ROAD P271, TURN LEFT TO JOIN R33 STRAIGHT INTO MARK STREET, TURN LEFT INTO HIGH STREET, TURN LEFT INTO KRUGER STREET, INTO THE RANK, PICK AND DROP PASSENGERS		
12.16	2207J92207J900052980 - UBIVANYANA TO PAULPIETERSBURG FROM UBIVANYANA TURN LEFT TO JOIN R33, STRAIGHT TO PAULPIETTERSBURG, TURN LEFT TO HIGH STREET, TURN RIGHT INTO KRUGER STREET, STRAIGHT INTO THE RANK, PICK AND DROP PASSENGERS		
12.17	2207J92207J900052981 - KLEMPSLUST TO PAULPIETERSBURG FROM APPROVED TAXI RANK KLEMPSLUST TURN LEFT TO JOIN R33, STRAIGHT TO PAULPIETTERSBURG, TURN LEFT TO HIGH STREET, TURN RIGHT INTO KRUGER STREET, STRAIGHT INTO THE RANK, DROP AND PICK PASSENGERS		
12.18		0055221 - PAULPIETERSBURG TO VR K PAULPIETERSBURG TO VRYHEID,	YHEID STRAIGHT TO NATAL SPAR, TURN RIGHT INTO R33, RIGHT INTO TAXI RANK IN VRYHEID.

		transport		GAZETTE	
23		Department:		_	
		Transport		LGKZNG47-2023-FEB	
	And And And And And And And And And And	Province of KwaZulu-Natal		REGION: ALL	
1)	Application Nur	nber: APP0150882	2)	Gazette Number: LGKZNG47-2023-FEB	
	Applicant: N SI		4)	Applicant Address: WARD 9	
		DLOQOLO TAXI ASSOCIATION		QOLOQOLO TRIBAL AUTHORITY MAGWAZA AREA UMZINTO 4200	
	Existing Licence ID NO. NOT APP	e Holder: NOT APPLICABLE PLICABLE	6)	Existing Licence Holder Address: NOT APPLICABLE	
7)	Type of applicat	tion: NEW OPERATING LICENCE	8)	Operating Licence Number: NOTAVAILABLE	
	Vehicle Type: M	IINIBUS	10)	1 X 15 (SEATED) + 0 (STANDING)	
11)	Region: UGU-O	GWINI			
12.1	22066V2206LS10	0056319 - UMZINTO TO QOLOQOLO			
		ED TAXI RANK LOAD AND PROCEED WITH P197 AN	ND PROCEED WITH	P75 TO QOLOQOLO LOCATION.	
12.2		0056323 - PORT SHEPSTONE TO QOLOQOLO			
12.3		ED TAXI RANK LOAD AND PROCEED WITH R102 PF 0056333 - NOMOYI TO UMZINTO	ROCEED SPOFU RO	DAD TO LELLAS DRIFT 5 TO QOLOQOLO LOCATION.	
12.0				PROCEED WITH D955 TO HELLOS TO UMZINTO TAXI RANK.	
12.4		0056318 - EMADUNGENI TO DURBAN.			
	TAXI RANK DRO ISIPINGO THRO	IP OFF ONLY PROCEED WITH P22 PROCEED WITH UGH JOYNER ROAD PROCEED WITH M35 DROP O	P23 ROAD VIA SC FF ONLY PROCEE	TH ROAD P75 PICK UP PROCEED WITH ROAD P197 VIA UMZINTO OTBURGH DROP OFF ONLY PROCEED WITH N2 FREEWAY VIA D WITH M35 DROP OFF ONLY PROCEED WITH PROSPECTON ROAD RBAN RANK DROP OFF AND LOAD BACK TO EMADUNGENI.	
12.5	2206LS2206LS00	0056320 - DURBAN TO QOLOQOLO.			
	FROM APPROVE TAXI RANK LOAD AND PROCEED WITH M4 PROCEED WITH N2 SOUTH AND PROCEED WITH P197 TO P75 AND QOLOQOLO GET TO LOCATION.				
12.6		0056322 - TURTON TO QOLOQOLO.			
12.7	FROM APPROVED TAXI RANK LOAD AND PROCEED TO SPOFU ROAD PROCEED WITH LELLOS DRIFT 5 TO QOLOQOLO LOCATION. 2206LS2206LS00056324 - DURBAN TO NOMOYI				
12.1	FROM APPROVED TAXI RANK LOAD AN PROCEED N2 SOUTH AND PROCEED WITH M4 PROCEED N2 SOUTH AND PROCEED WITH P197 TO P75 AND PROCEED WITH LELLOS DRIFT 5 TO D955 TO NOMOYI LOCATION.				
12.8	2206LS2206LS00	0056325 - DURBAN TO EMADUNGENI			
	FROM APPROVED TAXI RANK LOAD AND PROCEED WITH M4 PROCEED WITH N2 SOUTH PROCEED WITH P197 TO P75 PROCEED WITH UMGAI ROAD TO MADUNGENI AREA.				
12.9	2206LS2206LS00056328 - DADENI TO DURBAN				
		ED TAXI RANK LOAD AND PROCEED WITH D955 PF RWICK AVENUE.	ROCEED LELLOS D	RIFT TO P75 PROCEED WITH N2 NORTH PROCEED WITH M4	
12.10	2206LS2206LS00	0056329 - HYMAN TO TURTON			
		ED TAXI LOAD PROCEED WITH LELLOS DRIFT 5 PR	ROCEEWD WITH SP	POFU ROAD TO TURTON LOCATION.	
12.11		0056330 - LELLOS DRIFT TO TURTON			
12.12		ED TAXI RANK LOAD PROCEED WITH LELLOS DRII 2056331 - LELLOS DRIFT TO DURBAN	T 5 TO SPOFU RO	AD PROCEED TO TURTON LOCATION.	
	FROM APPROVE		5 PROCEED WITH	D955 BHOBHWENI LOATION PROCEED TO R102 PROCEED WITH	
12.13		0056332 - EMADUNGENI TO UMGOHA			
	FROM APPROVE	ED TAXI RANK LOAD AND PROCEED WITH MADUN	GENI ROAD PROCI	EED WITH P75 TO P197 PROCEED TO UMHOHA TAXI RANK.	
12.14	2206LS2206SH1	0056326 - QOLOQOLO TO SCOTTBURGH			
	TAXI RANK.		PROCEED WITH P	197VIA UMZINTO PROCEED WITH P22 TO P23 TO SCOTTBURGH	
12.15	2206SH2206LS1	0056327 - SCOTTBURGH TO QOLOQOLO			
12.16		ED TAXI TRANK LOAD PROCEED WITH P23 TO P22 10055990 - QOLOQOLO TO UMZINTO.	PROCEED WITH P	197 TO P75 TO QOLOQOLO LOACTION.	
		LO TAXI RANK PICK UP AND PROCEED WITH ROA	d P75 Joining UM	ZINTO TAXI RANK DIRECT AND RETURN.	
12.17		10055993 - QOLOQOLO TO PORT SHEPSTONE	H LELLOS DRIFT 5	PICK UP AND PROCEED WITH SPOFU ROAD PICK UP AND	
		R102 DIRECT TO PORT SHEPSTONE RANK AND L			



# transport Department:

Department: Transport **Province of KwaZulu-Natal** 

#### GAZETTE LGKZNG47-2023-FEB

**REGION: ALL** 

	FROM QOLOQOLO TAXI RANK PICK UP AND PROCEED WITH P197 ROAD, FROM P19 TO N2 FREEWAY PROCEEDING TO DURBAN JOYNER ROAD DROP OFF ONLY PROCEED TO M35 ROAD DROP OFF ONLY PROCEED WITH PROSPECTON ROAD JOINING OLD MAIN ROAD ISIPINGO JOINING M35 DROP OFF ONLY PROCEED TO R102 DROP OFF ONLY PROCEED WITH HIMALAYA ROAD DROP OFF ONLY PROCEED TO M4 FREEWAY TO DURBAN RANK IN WARWICK AVENUE AND RETURN USING M4 FREEWAY BACK TO N2 DIRECT AND RETURN TO KWA QOLOQOLO.
12.19	2209WC2206LS00055995 - NOMOYI TO DURBAN
	FROM NOMOYI /SNAGQU PICK UP AND PROCEED WITH D955 ROAD PICK UP PROCEED WITH LELLOS DRIFT 5 PICK UP A PROCEED WITH ROAD P75 PICK UP AND PROCEED WITH ROAD P197 INTO UMZINTO TAXI RANK, DROP OFF ONLY WITH ROAD P22 JOIN P23 ROAD INTO SCOTTBURGH TAXI RANK DROP OFF ONLY PROCEED WITH N2 FREEWAY INTO ISIPINGO DROP OFF ONLY, PROCEED WITH JOYNER ROADE DROP OFF ONLY PROCEED WITH M35 DROP OFF ONLY, CROSS PROSPECTON ROAD WITH RANA ROAD DROP OFF ONLY PROCEED WITH M35 DROP OFF ONLY CROSS PROSPECTON ROAD WITH RANA ROAD DROP OFF ONLY PROCEED.
12.20	2209WC2209WC00055992 - QOLOQOLO TO TURTON
	FROM QOLOQOLO PROCEED WITH P75 PICK UP AND PROCEED WITH LELLOS DRIFT 5 PICK UP PROCEED WITH SPOFU ROAD PICK UP AND PROCEED TO TURTON RANK AND LOAD BACK TO QOLOQOLO.
L	·

		transport		GAZETTE	
2		Department:		_	
		Transport		LGKZNG47-2023-FEB	
	ANNU SAUL	Province of KwaZulu-Natal		REGION: ALL	
1)	Application Nur	nber: APP0150884	2)	Gazette Number: LGKZNG47-2023-FEB	
	Applicant: N SI		4)	Applicant Address: WARD 9	
		DLOQOLO TAXI ASSOCIATION		QOLOQOLO TRIBAL AUTHORITY MAGWAZA AREA UMZINTO 4200	
	Existing Licence ID NO. NOT APP	e Holder: NOT APPLICABLE PLICABLE	6)	Existing Licence Holder Address: NOT APPLICABLE	
7)	Type of applicat	tion: NEW OPERATING LICENCE	8)	Operating Licence Number: NOTAVAILABLE	
9)	Vehicle Type: M	INIBUS	10)	1 X 15 (SEATED) + 0 (STANDING)	
11)	Region: UGU-O	GWINI			
12.1	22066V2206LS10	0056319 - UMZINTO TO QOLOQOLO			
		ED TAXI RANK LOAD AND PROCEED WITH P197 AN	ND PROCEED WITH	P75 TO QOLOQOLO LOCATION.	
12.2		0056323 - PORT SHEPSTONE TO QOLOQOLO			
12.3		ED TAXI RANK LOAD AND PROCEED WITH R102 PF 0056333 - NOMOYI TO UMZINTO	ROCEED SPOFU RO	DAD TO LELLAS DRIFT 5 TO QOLOQOLO LOCATION.	
12.5				PROCEED WITH D955 TO HELLOS TO UMZINTO TAXI RANK.	
12.4		0056318 - EMADUNGENI TO DURBAN.	DELECTOR DAIL 1 31	HOCELD WITH DS55 TO HELLOS TO UMZINTO TAXI HANK.	
	TAXI RANK DRO ISIPINGO THRO	P OFF ONLY PROCEED WITH P22 PROCEED WITH UGH JOYNER ROAD PROCEED WITH M35 DROP O	P23 ROAD VIA SC FF ONLY PROCEED	TH ROAD P75 PICK UP PROCEED WITH ROAD P197 VIA UMZINTO OTBURGH DROP OFF ONLY PROCEED WITH N2 FREEWAY VIA D WITH M35 DROP OFF ONLY PROCEED WITH PROSPECTON ROAD RBAN RANK DROP OFF AND LOAD BACK TO EMADUNGENI.	
12.5	2206LS2206LS00	0056320 - DURBAN TO QOLOQOLO.			
	FROM APPROVE TAXI RANK LOAD AND PROCEED WITH M4 PROCEED WITH N2 SOUTH AND PROCEED WITH P197 TO P75 AND QOLOQOLO GET TO LOCATION.				
12.6		0056322 - TURTON TO QOLOQOLO.			
12.7	FROM APPROVED TAXI RANK LOAD AND PROCEED TO SPOFU ROAD PROCEED WITH LELLOS DRIFT 5 TO QOLOQOLO LOCATION. 2206LS2206LS00056324 - DURBAN TO NOMOYI				
	FROM APPROVED TAXI RANK LOAD AN PROCEED N2 SOUTH AND PROCEED WITH M4 PROCEED N2 SOUTH AND PROCEED WITH P197 TO P75 AND PROCEED WITH LELLOS DRIFT 5 TO D955 TO NOMOVI LOCATION.				
12.8	2206LS2206LS00	0056325 - DURBAN TO EMADUNGENI			
	TO MADUNGEN	ROAD TO MADUNGENI AREA.	DCEED WITH N2 SO	UTH PROCEED WITH P197 TO P75 PROCEED WITH UMGAI ROAD	
12.9	2206LS2206LS00056328 - DADENI TO DURBAN				
		ED TAXI RANK LOAD AND PROCEED WITH D955 PF RWICK AVENUE.	ROCEED LELLOS D	RIFT TO P75 PROCEED WITH N2 NORTH PROCEED WITH M4	
12.10	2206LS2206LS00	0056329 - HYMAN TO TURTON			
	FROM APPROVE	ED TAXI LOAD PROCEED WITH LELLOS DRIFT 5 PP	ROCEEWD WITH SP	POFU ROAD TO TURTON LOCATION.	
12.11	2206LS2206LS00	0056330 - LELLOS DRIFT TO TURTON			
		ED TAXI RANK LOAD PROCEED WITH LELLOS DRIP	FT 5 TO SPOFU RO	AD PROCEED TO TURTON LOCATION.	
12.12		0056331 - LELLOS DRIFT TO DURBAN			
		ED TAXI HANK AND PHOCEED EITH LELLOS DHIFT ROCEED WITH M4 TO WARWICK TAXI RANK.	5 PROCEED WITH	D955 BHOBHWENI LOATION PROCEED TO R102 PROCEED WITH	
12.13	2206LS2206LS00	0056332 - EMADUNGENI TO UMGOHA			
10.14		ED TAXI RANK LOAD AND PROCEED WITH MADUN 0056326 - QOLOQOLO TO SCOTTBURGH	GENI ROAD PROCE	EED WITH P75 TO P197 PROCEED TO UMHOHA TAXI RANK.	
12.14			PROCEED WITH P	197VIA UMZINTO PROCEED WITH P22 TO P23 TO SCOTTBURGH	
12.15		0056327 - SCOTTBURGH TO QOLOQOLO			
	FROM APPROVE	ED TAXI TRANK LOAD PROCEED WITH P23 TO P22	PROCEED WITH P	197 TO P75 TO QOLOQOLO LOACTION.	
12.16	6 2209WC22066V10055990 - QOLOQOLO TO UMZINTO.				
	-	LO TAXI RANK PICK UP AND PROCEED WITH ROA	D P75 JOINING UM	ZINTO TAXI RANK DIRECT AND RETURN.	
12.17		0055993 - QOLOQOLO TO PORT SHEPSTONE			
	FROM QOLOQOLO PROCEED WITH P75 PICK AND PROCEED WITH LELLOS DRIFT 5 PICK UP AND PROCEED WITH SPOFU ROAD PICK UP AND PROCEED WITH R102 DIRECT TO PORT SHEPSTONE RANK AND LOAD BACK TO QOLOQOLO.				



Transport Province of KwaZulu-Natal

#### GAZETTE LGKZNG47-2023-FEB

**REGION: ALL** 

2209WC2206LS00055991 - QOLOQOLO TO DURBAN.
FROM QOLOQOLO TAXI RANK PICK UP AND PROCEED WITH P197 ROAD, FROM P19 TO N2 FREEWAY PROCEEDING TO DURBAN JOYNER ROAD DROP OFF ONLY PROCEED TO M35 ROAD DROP OFF ONLY PROCEED WITH PROSPECTON ROAD JOINING OLD MAIN ROAD ISIPINGO JOINING M35 DROP OFF ONLY PROCEED TO R102 DROP OFF ONLY PROCEED WITH HIMALAYA ROAD DROP OFF ONLY PROCEED TO M4 FREEWAY TO DURBAN RANK IN WARWICK AVENUE AND RETURN USING M4 FREEWAY BACK TO N2 DIRECT AND RETURN TO KWA QOLOQOLO.
2209WC2206LS00055995 - NOMOYI TO DURBAN
FROM NOMOYI /SNAGQU PICK UP AND PROCEED WITH D955 ROAD PICK UP PROCEED WITH LELLOS DRIFT 5 PICK UP A PROCEED WITH ROAD P75 PICK UP AND PROCEED WITH ROAD P197 INTO UMZINTO TAXI RANK, DROP OFF ONLY WITH ROAD P22 JOIN P23 ROAD INTO SCOTTBURGH TAXI RANK DROP OFF ONLY PROCEED WITH N2 FREEWAY INTO ISIPINGO DROP OFF ONLY, PROCEED WITH JOYNER ROADE DROP OFF ONLY PROCEED WITH M35 DROP OFF ONLY. CROSS PROSPECTON ROAD WITH RANA ROAD DROP OFF ONLY PROCEED WITH M35 DROP OFF ONLY CROSS PROSPECTON ROAD WITH RANA ROAD DROP OFF ONLY PROCEED.
2209WC2209WC00055992 - QOLOQOLO TO TURTON
FROM QOLOQOLO PROCEED WITH P75 PICK UP AND PROCEED WITH LELLOS DRIFT 5 PICK UP PROCEED WITH SPOFU ROAD PICK UP AND PROCEED TO TURTON RANK AND LOAD BACK TO QOLOQOLO.

		transport		GAZETTE
9		Department:		LGKZNG47-2023-FEB
4	ALL ALL ALL ALL ALL ALL ALL ALL ALL ALL	Transport <b>Province of KwaZulu-Natal</b>		REGION: ALL
1)	Application Nur	nber: APP0150885	2)	Gazette Number: LGKZNG47-2023-FEB
3)	Applicant: S HL ID NO. 65041453 Association: NY		4)	Applicant Address: P O BOX 2287 PORT SHEPSTONE
5)	Existing Licenc ID NO. NOT APP	e Holder: NOT APPLICABLE PLICABLE	6)	4240 Existing Licence Holder Address: NOT APPLICABLE
7)	Type of applicat	tion: NEW OPERATING LICENCE	8)	Operating Licence Number: NOTAVAILABLE
9)	Vehicle Type: M	IINIBUS	10)	1 X 15 (SEATED) + 0 (STANDING)
11)	Region: UGU-O	GWINI		
12.1	22067A22067A0	0054999 - NYANDEZULU TO PORT SHEPSTONE		
	NDUMENI FARM PROCEED TO P	I TURN OFF DIP TANK, WESELI, BHULUNGA, THAFENI K ORT SHEPSTONE USING PARAGRAPH 01 DIRECT AND	WAHLONGWA	ORE ROAD A442, MAPHUMULO, NKOMO, DLANGENI ESIKHALENI, A, BHEQU, BRIDGE, INSINGIZI SCHOOL D1055 BACK TO P55 NDEZULU P55 PROCEED TO PORT SHEPSTONE TURN RIGHT TO URN AROUND PROCEED AND JOIN P55 TO PORT SHEPSTONE TAXI
12.2	22067A22067A0	0055002 - ESIGQONGWENI TO PORT SHEPSTONE		
	STORE, MDLUN	GWANA, SANGWENI, RANK, BETINIA, SPORT GROUND, MEMEZI, NORWEGIAN CHURCH, KZT JOIN N2 MARBUR	KLUSNER FA	BOMELA CHURCH, FAITH MISSION, KWATATA, NQOKO BOTTLE RM SETTLEMENT STORE, TURN LEFT IZOTSHA ROBOTS, ZEST, RIGHT INTO MANDELA DRIVE, BATES, PORT SHEPSTONE TAXI
12.3	22067A2206EZ0	0055003 - ESIGQONGWENI TO MARGATE		
	FROM ESIGQOKWENI CRÈCHE MACHU TURN RIGHT INTO P55 INYANDEZULU KWANTAKA, BOMELA CHURCH, FAITH MISSION, KWATATA, NQOKO BOTTLE STORE, MDLUNGWANA, SANGWENI RANK, BETINA SPORT GROUND, KLUSNER FARM SETTLEMENT STORE, GO THROUGH IZOTSHA ROBOTS, KWAFOSI, SOUTH COAST MALL, JOIN R620. SHELLY BEACH BUS STOP, UNION MOTORS, ST MITCHEL, UVONGO BUS STOP, DOUGLAS MITCHEL, BIRD PARK DROP OFF, FEDERATED TIMBERS, MANABA, LUCKY LOMATI, MIDAS, TURN LEFT AT ROBOT INTO MARINE DRIVE, MARGATE HOTEL, MARGATE SANDS, TURN RIGHT INTO UPLAND ROAD AND TURN RIGHT INTO ERASMUS ROAD, SAPS, AND TURN LEFT INTO R620 TO MARGATE TAXI RANK DIRECT AND RETURN USING THE SAME ROUTE.			
12.4	2206EZ2206EZ0	0055001 - SANGWENI TO MARGATE		
	BOUNDARY TUP	RN AROUND TO P55 TOWARDS, MARGATE DIRECT AND		GUMBI, MTOLO PICK UP, NKOSI NDWALANE, IZOTSHA RIVER
12.5	2206F42206EZ00	0055000 - NYANDEZULU TO MARGATE		
	FROM OHLANGENI (BOUNDARIES), EZIMANGWENI, MAVUNDLA SCHOOL TURN SHELEMBE FLUSNERS FARM, STAND PIPE, MSIKABA A2410, SANGWENI TAXI RANK, BETHANI SPORT GROUND, BUYANI, CROSS ROBOTS P55, FOSI, SHELLY BEACH BUS STOP, TURN RIGHT AND JOIN R620. PICK & PAY, UNION MOTORS, ST MIKES DROP OFF R620, UVONGO BUS STOP, DOUGLAS MITCHEL BIRD PARK DROP OFF, FEDERATED TIMBERS, MANABA, LUCKYS LOMAN, MIDAS, INTO MARINE DRIVE, ROAD, INTO R620, TO MARGATE TAXI.			
12.6	2206LS22067A10	0054998 - GUGULETHU TO PORT SHEPSTONE		
	CHURCH, FAITH	I CHURCH, KWATATA, NQOKO BOTTLE STORE, MDLUN TORE, TURN LEFT IZOTSHA ROBOTS, ZEST, APOSTOD	GWANA, SANO EN, MEMEZI, M	P55 NORTON FARM. NYANDEZULU RANK, KWANTAKA, BOMELA SWENI RANK, BETENIA, SPORT GROUND, FLUSNER FARM JORWEGIAN CHURCH, KZT, JOIN N2 MARBURG AND TURN RIGHT INTO PORT SHEPSTONE RANK DIRECT AND RETURN.
	(THESE ARE PIC	CKING AND DROPPINGS).		
	ALTERNATIVE 1			
	MADLALA, MAN	SFIELD FARM, LAYNETTE ROAD, D178 MCHUNU STORE	, MBUMBAZI,	PADDOCK ROAD, TURN LEFT AT PLANGWENI, MATHANGE, TURN OFF NORTON FARM, NYANDEZULU TAXI RANK, PROCEED TREET TO PORT SHEPSTONE TAXI RANK DIRECT AND RETURN.
	ALTERNATIVE 2			
		MAFU, NO. 1 THINGWANA BRIDGE, MADWALENI, KWAM		NZINDLE, KWA MAFU, NO1. THINGWANA BRIDGE, MADWALENI, ILWAY TRACKING TURN RIGHT P55 USING ROUTE STATE ON
	ALTERNATIVE 3	L		
	OF GOD, SANG OSLO BEACH 01	WENI, BUYANI, CROSS IZOTSHA ROBOTS P55, FOSI, TU I, OLSO BEACH 02, DAWN VIEW, SHIP WRECK, HOSPIT/	IRN LEFT MYC AL, CORNER S	255 NYANDEZULU, KWANTAKA, BOMELA, KWATATA, ASSEMBLIES JLA, DRIVE INN, MC DONALD FARM, NASH GARAGE, BOBOYI RIVER, STREET, MCARTHUR STREET REYNOLD STREET, DENNIS INTO RIDER STREET INTO PORT SHEPSTONE TAXI RANK DIRECT

1		4 4 4 4 4 4 4 4 4 4 4 4 4 4 4 4 4 4 4 4		0 A 7 F 7 F F
1		transport		GAZETTE
1		Department: Transport		LGKZNG47-2023-FEB
~	AND AND A SAULE	Province of KwaZulu-Natal		REGION: ALL
1)	Application Nur	nber: APP0150886	2)	Gazette Number: LGKZNG47-2023-FEB
3)	Applicant: N SI		4)	Applicant Address:
	ID NO. 88020213 Association: QC	DLOQOLO TAXI ASSOCIATION		WARD 9 QOLOQOLO TRIBAL AUTHORITY
				MAGWAZA AREA UMZINTO
				4200
5)	ID NO. NOT APP	e Holder: NOT APPLICABLE PLICABLE	6)	Existing Licence Holder Address: NOT APPLICABLE
7)		tion: NEW OPERATING LICENCE	8)	Operating Licence Number: NOTAVAILABLE
9)	Vehicle Type: M		10)	1 X 15 (SEATED) + 0 (STANDING)
11) 12.1	Region: UGU-O			
12.1		ED TAXI RANK LOAD AND PROCEED WITH P197 ANI		
12.2		0056323 - PORT SHEPSTONE TO QOLOQOLO		
	FROM APPROVE	ED TAXI RANK LOAD AND PROCEED WITH R102 PR	OCEED SPOFU RO	DAD TO LELLAS DRIFT 5 TO QOLOQOLO LOCATION.
12.3	2206LS22066V10	0056333 - NOMOYI TO UMZINTO		
			LELLOS DRIFT 5	PROCEED WITH D955 TO HELLOS TO UMZINTO TAXI RANK.
12.4		0056318 - EMADUNGENI TO DURBAN.		
	TAXI RANK DRC	OP OFF ONLY PROCEED WITH P22 PROCEED WITH UGH JOYNER ROAD PROCEED WITH M35 DROP OF	P23 ROAD VIA SC F ONLY PROCEE	TH ROAD P75 PICK UP PROCEED WITH ROAD P197 VIA UMZINTO OTBURGH DROP OFF ONLY PROCEED WITH N2 FREEWAY VIA D WITH M35 DROP OFF ONLY PROCEED WITH PROSPECTON ROAD
12.5		EEWAY PROCEED WITH M4 FREEWAY TO WARWIC 0056320 - DURBAN TO QOLOQOLO.	CK AVENUE IN DUP	RBAN RANK DROP OFF AND LOAD BACK TO EMADUNGENI.
12.0			EED WITH N2 SOU	TH AND PROCEED WITH P197 TO P75 AND QOLOQOLO GET TO
	LOCATION.			
12.6		0056322 - TURTON TO QOLOQOLO.		
12.7	FROM APPROVED TAXI RANK LOAD AND PROCEED TO SPOFU ROAD PROCEED WITH LELLOS DRIFT 5 TO QOLOQOLO LOCATION. 2206LS2206LS00056324 - DURBAN TO NOMOYI			
	FROM APPROVE		PROCEED WITH M	14 PROCEED N2 SOUTH AND PROCEED WITH P197 TO P75 AND
12.8	2206LS2206LS00	0056325 - DURBAN TO EMADUNGENI		
		ED TAXI RANK LOAD AND PROCEED WITH M4 PROC I ROAD TO MADUNGENI AREA.	CEED WITH N2 SO	UTH PROCEED WITH P197 TO P75 PROCEED WITH UMGAI ROAD
12.9	2206LS2206LS00	0056328 - DADENI TO DURBAN		
		ED TAXI RANK LOAD AND PROCEED WITH D955 PRO RWICK AVENUE.	OCEED LELLOS D	RIFT TO P75 PROCEED WITH N2 NORTH PROCEED WITH M4
12.10	2206LS2206LS00	0056329 - HYMAN TO TURTON		
	FROM APPROVE	ED TAXI LOAD PROCEED WITH LELLOS DRIFT 5 PRO	OCEEWD WITH SP	POFU ROAD TO TURTON LOCATION.
12.11	2206LS2206LS00	0056330 - LELLOS DRIFT TO TURTON		
10.10		ED TAXI RANK LOAD PROCEED WITH LELLOS DRIF	T 5 TO SPOFU RO	AD PROCEED TO TURTON LOCATION.
12.12		0056331 - LELLOS DRIFT TO DURBAN		
		ROCEED WITH M4 TO WARWICK TAXI RANK.	5 PROCEED WITH	D955 BHOBHWENI LOATION PROCEED TO R102 PROCEED WITH
12.13	2206LS2206LS00	0056332 - EMADUNGENI TO UMGOHA		
12.14	_		GENI ROAD PROCI	EED WITH P75 TO P197 PROCEED TO UMHOHA TAXI RANK.
12.14		0056326 - QOLOQOLO TO SCOTTBURGH ED TAXI RANK LOAD PROCEED WITH P75 PICK UP F	PROCEED WITH P	197VIA UMZINTO PROCEED WITH P22 TO P23 TO SCOTTBURGH
12.15		0056327 - SCOTTBURGH TO QOLOQOLO		
	FROM APPROVE	ED TAXI TRANK LOAD PROCEED WITH P23 TO P22 I	PROCEED WITH P	197 TO P75 TO QOLOQOLO LOACTION.
12.16	2209WC22066V1	10055990 - QOLOQOLO TO UMZINTO.		
40.17		LO TAXI RANK PICK UP AND PROCEED WITH ROAD	0 P75 JOINING UM	ZINTO TAXI RANK DIRECT AND RETURN.
12.17				
	FROM QOLOQOLO PROCEED WITH P75 PICK AND PROCEED WITH LELLOS DRIFT 5 PICK UP AND PROCEED WITH SPOFU ROAD PICK UP AND PROCEED WITH R102 DIRECT TO PORT SHEPSTONE RANK AND LOAD BACK TO QOLOQOLO.			



Transport Province of KwaZulu-Natal

#### GAZETTE LGKZNG47-2023-FEB

**REGION: ALL** 

12.18	2209WC2206LS00055991 - QOLOQOLO TO DURBAN.
	FROM QOLOQOLO TAXI RANK PICK UP AND PROCEED WITH P197 ROAD, FROM P19 TO N2 FREEWAY PROCEEDING TO DURBAN JOYNER ROAD DROP OFF ONLY PROCEED TO M35 ROAD DROP OFF ONLY PROCEED WITH PROSPECTON ROAD JOINING OLD MAIN ROAD ISIPINGO JOINING M35 DROP OFF ONLY PROCEED TO R102 DROP OFF ONLY PROCEED WITH HIMALAYA ROAD DROP OFF ONLY PROCEED TO M4 FREEWAY TO DURBAN RANK IN WARWICK AVENUE AND RETURN USING M4 FREEWAY BACK TO N2 DIRECT AND RETURN TO KWA QOLOQOLO.
12.19	2209WC2206LS00055995 - NOMOYI TO DURBAN
	FROM NOMOYI /SNAGQU PICK UP AND PROCEED WITH D955 ROAD PICK UP PROCEED WITH LELLOS DRIFT 5 PICK UP A PROCEED WITH ROAD P75 PICK UP AND PROCEED WITH ROAD P197 INTO UMZINTO TAXI RANK, DROP OFF ONLY WITH ROAD P22 JOIN P23 ROAD INTO SCOTTBURGH TAXI RANK DROP OFF ONLY PROCEED WITH N2 FREEWAY INTO ISIPINGO DROP OFF ONLY, PROCEED WITH JOYNER ROADE DROP OFF ONLY PROCEED WITH M35 DROP OFF ONLY, CROSS PROSPECTON ROAD WITH RANA ROAD DROP OFF ONLY PROCEED WITH M35 DROP OFF ONLY CROSS PROSPECTON ROAD WITH RANA ROAD DROP OFF ONLY PROCEED.
12.20	2209WC2209WC00055992 - QOLOQOLO TO TURTON
	FROM QOLOQOLO PROCEED WITH P75 PICK UP AND PROCEED WITH LELLOS DRIFT 5 PICK UP PROCEED WITH SPOFU ROAD PICK UP AND PROCEED TO TURTON RANK AND LOAD BACK TO QOLOQOLO.

	<b>transport</b> Department:         Transport         Province of KwaZulu-Natal		GAZETTE LGKZNG47-2023-FEB REGION: ALL
1)	Application Number: APP0150887	2)	Gazette Number: LGKZNG47-2023-FEB
3)	Applicant: S HLOPHE ID NO. 6504145303082 Association: NYANDEZULU TAXI ASSOCIATION	4)	Applicant Address: P O BOX 2287 PORT SHEPSTONE
5)	Existing Licence Holder: NOT APPLICABLE ID NO. NOT APPLICABLE	6)	4240 Existing Licence Holder Address: NOT APPLICABLE
7)	Type of application: NEW OPERATING LICENCE	8)	Operating Licence Number: NOTAVAILABLE
9)	Vehicle Type: MINIBUS	0) 10)	1 X 15 (SEATED) + 0 (STANDING)
11)	Region: UGU-OGWINI	10,	
12.1	22067A22067A00054999 - NYANDEZULU TO PORT SHEPSTONE		
	NYANDEZULU TAXI RANK, MBUTHWENI, SHABENI, THINGWANA RIV NDUMENI FARM TURN OFF DIP TANK, WESELI, BHULUNGA, THAFEN PROCEED TO PORT SHEPSTONE USING PARAGRAPH 01 DIRECT AN KWAMAMTOLO STORE ROAD A2408, SHIBE TO MASELE, MBELE MKI RANK.	II KWAHLONGWA	A, BHEQU, BRIDGE, INSINGIZI SCHOOL D1055 BACK TO P55 NDEZULU P55 PROCEED TO PORT SHEPSTONE TURN RIGHT TO
12.2	22067A22067A00055002 - ESIGQONGWENI TO PORT SHEPSTONE		
	ESIGQOKWENI CRÈCHE, MACHI, TURN RIGHT INTO P55 INYANDEZU STORE, MDLUNGWANA, SANGWENI, RANK, BETINIA, SPORT GROUN APOSTOLIDEN, MEMEZI, NORWEGIAN CHURCH, KZT JOIN N2 MARBI RANK DIREOT AND RETURN.	ND, KLUSNER FÅ	RM SETTLEMENT STORE, TURN LEFT IZOTSHA ROBOTS, ZEST,
12.3	22067A2206EZ00055003 - ESIGQONGWENI TO MARGATE		
	FROM ESIGQOKWENI CRÈCHE MACHU TURN RIGHT INTO P55 INYAI BOTTLE STORE, MDLUNGWANA, SANGWENI RANK, BETINA SPORT KWAFOSI, SOUTH COAST MALL, JOIN R620. SHELLY BEACH BUS ST PARK DROP OFF, FEDERATED TIMBERS, MANABA, LUCKY LOMATI, I SANDS, TURN RIGHT INTO UPLAND ROAD AND TURN RIGHT INTO EI DIRECT AND RETURN USING THE SAME ROUTE.	GROUND, KLUSN TOP, UNION MOT MIDAS, TURN LE	VER FARM SETTLEMENT STORE, GO THROUGH IZOTSHA ROBOTS, ORS, ST MITCHEL, UVONGO BUS STOP, DOUGLAS MITCHEL, BIRD FT AT ROBOT INTO MARINE DRIVE, MARGATE HOTEL, MARGATE
12.4	2206EZ2206EZ00055001 - SANGWENI TO MARGATE		
	FROM SANGWENI TAXI RANK TURN LEFT TO ROAD D1014, MZOTHO BOUNDARY TURN AROUND TO P55 TOWARDS, MARGATE DIRECT A		GUMBI, MTOLO PICK UP, NKOSI NDWALANE, IZOTSHA RIVER
12.5	2206F42206EZ00055000 - NYANDEZULU TO MARGATE		
	FROM OHLANGENI (BOUNDARIES), EZIMANGWENI, MAVUNDLA SCH TAXI RANK, BETHANI SPORT GROUND, BUYANI, CROSS ROBOTS PS UNION MOTORS, ST MIKES DROP OFF R620, UVONGO BUS STOP, D LOMAN, MIDAS, INTO MARINE DRIVE, ROAD, INTO R620, TO MARGAT	55, FOSI, SHELLY OUGLAS MITCHE	BEACH BUS STOP, TURN RIGHT AND JOIN R620. PICK & PAY,
12.6	2206LS22067A10054998 - GUGULETHU TO PORT SHEPSTONE		
	1. GUGULETHU D916, OKHALWENI, MADLALA, RAILWAY TRACKING, CHURCH, FAITH CHURCH, KWATATA, NQOKO BOTTLE STORE, MDLI SETTLEMENT STORE, TURN LEFT IZOTSHA ROBOTS, ZEST, APOSTC MANDELA DRIVE GATES, PORT NATAL, TAJ HOTEL, TURN LEFT ROE	UNGWANA, SANO DDEN, MEMEZI, M	GWENI RANK, BETENIA, SPORT GROUND, FLUSNER FARM NORWEGIAN CHURCH, KZT, JOIN N2 MARBURG AND TURN RIGHT
	(THESE ARE PICKING AND DROPPINGS).		
	ALTERNATIVE 1.		
	GUGULETHU D916 OKHALWENI, MADLALA, RAILWAY TRACKING, TU MADLALA, MANSFIELD FARM, LAYNETTE ROAD, D178 MCHUNU STO WITH PICKUPS AND DROPS ON PARAGRAPH 01 TURN LEFT AT ROB	RE, MBUMBAZI,	TURN OFF NORTÓN FARM, NYANDEZULU TAXÍ RANK, PROČEED
	ALTERNATIVE 2.		
	GUGULETHU D916 OKHALWENI SPORT GROUNDS, COMMUNITY HAI MZINDLE, KWA MAFU, NO. 1 THINGWANA BRIDGE, MADWALENI, KW PARAGRAPH 02.	LL ESIKHALENI, I AMAFU NO.2, RA	MZINDLE, KWA MAFU, NO1. THINGWANA BRIDGE, MADWALENI, ILWAY TRACKING TURN RIGHT P55 USING ROUTE STATE ON
	ALTERNATIVE 3.		
	GUGULETHU D916 OKHALWENI, MADLALA, NSANGWINI, MADLALA T OF GOD, SANGWENI, BUYANI, CROSS IZOTSHA ROBOTS P55, FOSI, OSLO BEACH 01, OLSO BEACH 02, DAWN VIEW, SHIP WRECK, HOSP SHEPSTONE STREET, QUARRY ROAD CROSS ROBOT AT NELSON M AND RETURN.	TURN LEFT MYC PITAL, CORNER S	DLA, DRIVE INN, MC DONALD FARM, NASH GARAGE, BOBOYI RIVER, STREET, MCARTHUR STREET REYNOLD STREET, DENNIS

5		transport		GAZETTE
Z		Transport Province of KwaZulu-Natal		REGION: ALL
1)	Application Nur	nber: APP0150890	2)	Gazette Number: LGKZNG47-2023-FEB
3)	Applicant: EN Z ID NO. 64010809 Association: N		4)	Applicant Address: PO BOX 43 PORT SHEPSTONE 4240
5)	Existing Licenc ID NO. NOT APP	e Holder: NOT APPLICABLE PLICABLE	6)	Existing Licence Holder Address: NOT APPLICABLE
7)	Type of application	tion: NEW OPERATING LICENCE	8)	Operating Licence Number: NOTAVAILABLE
9)	Vehicle Type: N	IINIBUS	10)	1 X 15 (SEATED) + 0 (STANDING)
11)	Region: UGU-O	GWINI		
12.1	22067A22067A0	0054999 - NYANDEZULU TO PORT SHEPSTONE		
	NDUMENI FARM PROCEED TO P	I TURN OFF DIP TANK, WESELI, BHULUNGA, THAF ORT SHEPSTONE USING PARAGRAPH 01 DIRECT	ENI KWAHLONGWA	TORE ROAD A442, MAPHUMULO, NKOMO, DLANGENI ESIKHALENI, A, BHEQU, BRIDGE, INSINGIZI SCHOOL D1055 BACK TO P55 NDEZULU P55 PROCEED TO PORT SHEPSTONE TURN RIGHT TO URN AROUND PROCEED AND JOIN P55 TO PORT SHEPSTONE TAXI
12.2	22067A22067A0	0055002 - ESIGQONGWENI TO PORT SHEPSTONE	E	
	STORE, MDLUN	GWANA, SANGWENI, RANK, BETINIA, SPORT GRO MEMEZI, NORWEGIAN CHURCH, KZT JOIN N2 MA	DUND, KLUSNER FÅ	BOMELA CHURCH, FAITH MISSION, KWATATA, NQOKO BOTTLE RM SETTLEMENT STORE, TURN LEFT IZOTSHA ROBOTS, ZEST, RIGHT INTO MANDELA DRIVE, BATES, PORT SHEPSTONE TAXI
12.3	22067A2206EZ0	0055003 - ESIGQONGWENI TO MARGATE		
	FROM ESIGQOKWENI CRÈCHE MACHU TURN RIGHT INTO P55 INYANDEZULU KWANTAKA, BOMELA CHURCH, FAITH MISSION, KWATATA, NQOKO BOTTLE STORE, MDLUNGWANA, SANGWENI RANK, BETINA SPORT GROUND, KLUSNER FARM SETTLEMENT STORE, GO THROUGH IZOTSHA ROBOTS, KWAFOSI, SOUTH COAST MALL, JOIN R620. SHELLY BEACH BUS STOP, UNION MOTORS, ST MITCHEL, UVONGO BUS STOP, DOUGLAS MITCHEL, BIRD PARK DROP OFF, FEDERATED TIMBERS, MANABA, LUCKY LOMATI, MIDAS, TURN LEFT AT ROBOT INTO MARINE DRIVE, MARGATE HOTEL, MARGATE SANDS, TURN RIGHT INTO UPLAND ROAD AND TURN RIGHT INTO ERASMUS ROAD, SAPS, AND TURN LEFT INTO R620 TO MARGATE TAXI RANK DIRECT AND RETURN USING THE SAME ROUTE.			
12.4	2206EZ2206EZ0	0055001 - SANGWENI TO MARGATE		
	BOUNDARY TUP	RN AROUND TO P55 TOWARDS, MARGATE DIREC		GUMBI, MTOLO PICK UP, NKOSI NDWALANE, IZOTSHA RIVER
12.5	2206F42206EZ0	0055000 - NYANDEZULU TO MARGATE		
	FROM OHLANGENI (BOUNDARIES), EZIMANGWENI, MAVUNDLA SCHOOL TURN SHELEMBE FLUSNERS FARM, STAND PIPE, MSIKABA A2410, SANGWENI TAXI RANK, BETHANI SPORT GROUND, BUYANI, CROSS ROBOTS P55, FOSI, SHELLY BEACH BUS STOP, TURN RIGHT AND JOIN R620. PICK & PAY, UNION MOTORS, ST MIKES DROP OFF R620, UVONGO BUS STOP, DOUGLAS MITCHEL BIRD PARK DROP OFF, FEDERATED TIMBERS, MANABA, LUCKYS LOMAN, MIDAS, INTO MARINE DRIVE, ROAD, INTO R620, TO MARGATE TAXI.			
12.6	2206LS22067A1	0054998 - GUGULETHU TO PORT SHEPSTONE		
	CHURCH, FAITH SETTLEMENT S	I CHURCH, KWATATA, NQOKO BOTTLE STORE, M TORE, TURN LEFT IZOTSHA ROBOTS, ZEST, APO	DLUNGWANA, SANO STODEN, MEMEZI, M	P55 NORTON FARM. NYANDEZULU RANK, KWANTAKA, BOMELA GWENI RANK, BETENIA, SPORT GROUND, FLUSNER FARM NORWEGIAN CHURCH, KZT, JOIN N2 MARBURG AND TURN RIGHT INTO PORT SHEPSTONE RANK DIRECT AND RETURN.
	(THESE ARE PIC	CKING AND DROPPINGS).		
	ALTERNATIVE 1			
	MADLALA, MAN	SFIELD FARM, LAYNETTE ROAD, D178 MCHUNU S	STORE, MBUMBAZI,	PADDOCK ROAD, TURN LEFT AT PLANGWENI, MATHANGE, TURN OFF NORTON FARM, NYANDEZULU TAXI RANK, PROCEED TREET TO PORT SHEPSTONE TAXI RANK DIRECT AND RETURN.
	ALTERNATIVE 2	<u>.</u>		
		MAFU, NO. 1 THINGWANA BRIDGE, MADWALENI, I		MZINDLE, KWA MAFU, NO1. THINGWANA BRIDGE, MADWALENI, ILWAY TRACKING TURN RIGHT P55 USING ROUTE STATE ON
	ALTERNATIVE 3			
	GUGULETHU D916 OKHALWENI, MADLALA, NSANGWINI, MADLALA TURN RIGHT TO P55 NYANDEZULU, KWANTAKA, BOMELA, KWATATA, ASSEMBLIES OF GOD, SANGWENI, BUYANI, CROSS IZOTSHA ROBOTS P55, FOSI, TURN LEFT MYOLA, DRIVE INN, MC DONALD FARM, NASH GARAGE, BOBOYI RIVER, OSLO BEACH 01, OLSO BEACH 02, DAWN VIEW, SHIP WRECK, HOSPITAL, CORNER STREET, MCARTHUR STREET REYNOLD STREET, DENNIS SHEPSTONE STREET, QUARRY ROAD CROSS ROBOT AT NELSON MANDELA DRIVE INTO RIDER STREET INTO PORT SHEPSTONE TAXI RANK DIRECT AND RETURN.			

		<b>transport</b> Department: Transport <b>Province of KwaZulu-Natal</b>		GAZETTE LGKZNG47-2023-FEB REGION: ALL	
1)	Application Nun	nber: APP0150891	2)	Gazette Number: LGKZNG47-2023-FEB	
3)	Applicant: MM N ID NO. 79091153 Association: QC		4)	Applicant Address: P.O BOX 11321 QOLOQOLO 4200	
5)	Existing Licence ID NO. NOT APP	e Holder: NOT APPLICABLE PLICABLE	6)	Existing Licence Holder Address: NOT APPLICABLE	
7)	Type of applicat	ion: NEW OPERATING LICENCE	8)	Operating Licence Number: NOTAVAILABLE	
9)	Vehicle Type: M	INIBUS	10)	1 X 15 (SEATED) + 0 (STANDING)	
11)	Region: UGU-O	GWINI			
12.1	22066V2206LS10	0056319 - UMZINTO TO QOLOQOLO			
	FROM APPROVE	ED TAXI RANK LOAD AND PROCEED WITH P197 AN	ND PROCEED WITH	1 P75 TO QOLOQOLO LOCATION.	
12.2	22067A2206LS10	0056323 - PORT SHEPSTONE TO QOLOQOLO			
	FROM APPROVE	ED TAXI RANK LOAD AND PROCEED WITH R102 PF	ROCEED SPOFU R	OAD TO LELLAS DRIFT 5 TO QOLOQOLO LOCATION.	
12.3	2206LS22066V10	0056333 - NOMOYI TO UMZINTO			
	FROM APPROVE	ED TAXI RANK LOAD AND PROCEED WITH D955 TO	D LELLOS DRIFT 5	PROCEED WITH D955 TO HELLOS TO UMZINTO TAXI RANK.	
12.4	2206LS2206LS00	0056318 - EMADUNGENI TO DURBAN.			
	TAXI RANK DRO	P OFF ONLY PROCEED WITH P22 PROCEED WITH UGH JOYNER ROAD PROCEED WITH M35 DROP O	I P23 ROAD VIA SC FF ONLY PROCEE	TH ROAD P75 PICK UP PROCEED WITH ROAD P197 VIA UMZINTO OTBURGH DROP OFF ONLY PROCEED WITH N2 FREEWAY VIA D WITH M35 DROP OFF ONLY PROCEED WITH PROSPECTON ROAD RBAN RANK DROP OFF AND LOAD BACK TO EMADUNGENI.	
12.5	2206LS2206LS00	0056320 - DURBAN TO QOLOQOLO.			
	FROM APPROVE LOCATION.	E TAXI RANK LOAD AND PROCEED WITH M4 PROC	EED WITH N2 SOU	JTH AND PROCEED WITH P197 TO P75 AND QOLOQOLO GET TO	
12.6	2206LS2206LS00	0056322 - TURTON TO QOLOQOLO.			
	FROM APPROVED TAXI RANK LOAD AND PROCEED TO SPOFU ROAD PROCEED WITH LELLOS DRIFT 5 TO QOLOQOLO LOCATION.				
12.7	FROM APPROVE			M4 PROCEED N2 SOUTH AND PROCEED WITH P197 TO P75 AND	
12.8		LELLOS DRIFT 5 TO D955 TO NOMOYI LOCATION. 0056325 - DURBAN TO EMADUNGENI	•		
12.0	FROM APPROVE		CEED WITH N2 SC	OUTH PROCEED WITH P197 TO P75 PROCEED WITH UMGAI ROAD	
12.9		0056328 - DADENI TO DURBAN			
		ED TAXI RANK LOAD AND PROCEED WITH D955 PF RWICK AVENUE.	ROCEED LELLOS D	RIFT TO P75 PROCEED WITH N2 NORTH PROCEED WITH M4	
12.10	2206LS2206LS00	0056329 - HYMAN TO TURTON			
	FROM APPROVE	ED TAXI LOAD PROCEED WITH LELLOS DRIFT 5 PF	ROCEEWD WITH SI	POFU ROAD TO TURTON LOCATION.	
12.11	2206LS2206LS00	0056330 - LELLOS DRIFT TO TURTON			
		ED TAXI RANK LOAD PROCEED WITH LELLOS DRIF	T 5 TO SPOFU RO	AD PROCEED TO TURTON LOCATION.	
12.12	FROM APPROVE		5 PROCEED WITH	D955 BHOBHWENI LOATION PROCEED TO R102 PROCEED WITH	
12.13		ROCEED WITH M4 TO WARWICK TAXI RANK. 0056332 - EMADUNGENI TO UMGOHA			
			GENI ROAD PROC	EED WITH P75 TO P197 PROCEED TO UMHOHA TAXI RANK.	
12.14	2206LS2206SH1	0056326 - QOLOQOLO TO SCOTTBURGH			
	TAXI RANK.		PROCEED WITH F	197VIA UMZINTO PROCEED WITH P22 TO P23 TO SCOTTBURGH	
12.15		0056327 - SCOTTBURGH TO QOLOQOLO			
10.10	_	ED TAXI TRANK LOAD PROCEED WITH P23 TO P22	PROCEED WITH F	P197 TO P75 TO QOLOQOLO LOACTION.	
12.16					
12.17		LO TAXI RANK PICK UP AND PROCEED WITH ROAI 0055993 - QOLOQOLO TO PORT SHEPSTONE	d P75 Joining UM	IZINTO TAXI RANK DIRECT AND RETURN.	
12.17					
		LO PROCEED WITH P75 PICK AND PROCEED WITH R102 DIRECT TO PORT SHEPSTONE RANK AND L		PICK UP AND PROCEED WITH SPOFU ROAD PICK UP AND LOQOLO.	



Transport Province of KwaZulu-Natal

#### GAZETTE LGKZNG47-2023-FEB

**REGION: ALL** 

12.18	2209WC2206LS00055991 - QOLOQOLO TO DURBAN.		
FROM QOLOQOLO TAXI RANK PICK UP AND PROCEED WITH P197 ROAD, FROM P19 TO N2 FREEWAY PROCEEDING TO DURBAN JOY OFF ONLY PROCEED TO M35 ROAD DROP OFF ONLY PROCEED WITH PROSPECTON ROAD JOINING OLD MAIN ROAD ISIPINGO JOININ OFF ONLY PROCEED TO R102 DROP OFF ONLY PROCEED WITH HIMALAYA ROAD DROP OFF ONLY PROCEED TO M4 FREEWAY TO D WARWICK AVENUE AND RETURN USING M4 FREEWAY BACK TO N2 DIRECT AND RETURN TO KWA QOLOQOLO.			
12.19	2209WC2206LS00055995 - NOMOYI TO DURBAN		
	FROM NOMOYI /SNAGQU PICK UP AND PROCEED WITH D955 ROAD PICK UP PROCEED WITH LELLOS DRIFT 5 PICK UP A PROCEED WITH ROAD P75 PICK UP AND PROCEED WITH ROAD P197 INTO UMZINTO TAXI RANK, DROP OFF ONLY WITH ROAD P22 JOIN P23 ROAD INTO SCOTTBURGH TAXI RANK DROP OFF ONLY PROCEED WITH N2 FREEWAY INTO ISIPINGO DROP OFF ONLY, PROCEED WITH JOYNER ROADE DROP OFF ONLY PROCEED WITH M35 DROP OFF ONLY, CROSS PROSPECTON ROAD WITH RANA ROAD DROP OFF ONLY PROCEED WITH M35 DROP OFF ONLY CROSS PROSPECTON ROAD WITH RANA ROAD DROP OFF ONLY PROCEED.		
12.20	2209WC2209WC00055992 - QOLOQOLO TO TURTON		
	FROM QOLOQOLO PROCEED WITH P75 PICK UP AND PROCEED WITH LELLOS DRIFT 5 PICK UP PROCEED WITH SPOFU ROAD PICK UP AND PROCEED TO TURTON RANK AND LOAD BACK TO QOLOQOLO.		

		transport		GAZETTE
Q		Department:		LGKZNG47-2023-FEB
4	AND AND AND AND AND AND AND AND AND AND	Transport <b>Province of KwaZulu-Natal</b>		REGION: ALL
1)	Application Nur	nber: APP0150892	2)	Gazette Number: LGKZNG47-2023-FEB
	Application Null		2) 4)	Applicant Address:
3)	ID NO. 6401080		4)	PO BOX 43 PORT SHEPSTONE 4240
5)	Existing Licenc ID NO. NOT APP	e Holder: NOT APPLICABLE PLICABLE	6)	Existing Licence Holder Address: NOT APPLICABLE
7)	Type of application	tion: NEW OPERATING LICENCE	8)	Operating Licence Number: NOTAVAILABLE
9)	Vehicle Type: N		10)	1 X 15 (SEATED) + 0 (STANDING)
11)	Region: UGU-O			
12.1	22067A22067A0	0054999 - NYANDEZULU TO PORT SHEPSTONE		
	NDUMENI FARM PROCEED TO P	I TURN OFF DIP TANK, WESELI, BHULUNGA, THAFENI KV ORT SHEPSTONE USING PARAGRAPH 01 DIRECT AND F	VAHLONGWA RETURN NYA	TORE ROAD A442, MAPHUMULO, NKOMO, DLANGENI ESIKHALENI, A, BHEQU, BRIDGE, INSINGIZI SCHOOL D1055 BACK TO P55 NDEZULU P55 PROCEED TO PORT SHEPSTONE TURN RIGHT TO URN AROUND PROCEED AND JOIN P55 TO PORT SHEPSTONE TAXI
12.2	22067A22067A0	0055002 - ESIGQONGWENI TO PORT SHEPSTONE		
	STORE, MDLUN	GWANA, SANGWENI, RANK, BETINIA, SPORT GROUND, I MEMEZI, NORWEGIAN CHURCH, KZT JOIN N2 MARBURG	KLUSNER FÅ	BOMELA CHURCH, FAITH MISSION, KWATATA, NQOKO BOTTLE RM SETTLEMENT STORE, TURN LEFT IZOTSHA ROBOTS, ZEST, RIGHT INTO MANDELA DRIVE, BATES, PORT SHEPSTONE TAXI
12.3	22067A2206EZ0	0055003 - ESIGQONGWENI TO MARGATE		
	BOTTLE STORE KWAFOSI, SOU PARK DROP OF SANDS, TURN F	, MDLUNGWANA, SANGWENI RANK, BETINA SPORT GRO TH COAST MALL, JOIN R620. SHELLY BEACH BUS STOP F, FEDERATED TIMBERS, MANABA, LUCKY LOMATI, MID	OUND, KLUSM , UNION MOT AS, TURN LE	TAKA, BOMELA CHURCH, FAITH MISSION, KWATATA, NQOKO NER FARM SETTLEMENT STORE, GO THROUGH IZOTSHA ROBOTS, ORS, ST MITCHEL, UVONGO BUS STOP, DOUGLAS MITCHEL, BIRD FT AT ROBOT INTO MARINE DRIVE, MARGATE HOTEL, MARGATE SAPS, AND TURN LEFT INTO R620 TO MARGATE TAXI RANK
12.4	2206EZ2206EZ0	0055001 - SANGWENI TO MARGATE		
	BOUNDARY TUP	RN AROUND TO P55 TOWARDS, MARGATE DIRECT AND		GUMBI, MTOLO PICK UP, NKOSI NDWALANE, IZOTSHA RIVER
12.5	2206F42206EZ0	0055000 - NYANDEZULU TO MARGATE		
	TAXI RANK, BET UNION MOTORS LOMAN, MIDAS,	'HAŇI SPORT GROÜND, BUYANI, CROSS ROBOTS P55, F 5, ST MIKES DROP OFF R620, UVONGO BUS STOP, DOUG INTO MARINE DRIVE, ROAD, INTO R620, TO MARGATE 1	OSI, SHELLY GLAS MITCHI	LEMBE FLUSNERS FARM, STAND PIPE, MSIKABA A2410, SANGWENI BEACH BUS STOP, TURN RIGHT AND JOIN R620. PICK & PAY, EL BIRD PARK DROP OFF, FEDERATED TIMBERS, MANABA, LUCKYS
12.6	2206LS22067A1	0054998 - GUGULETHU TO PORT SHEPSTONE		
	CHURCH, FAITH SETTLEMENT S	I CHURCH, KWATATA, NQOKO BOTTLE STORE, MDLUNG	WANA, SANG	P55 NORTON FARM. NYANDEZULU RANK, KWANTAKA, BOMELA GWENI RANK, BETENIA, SPORT GROUND, FLUSNER FARM NORWEGIAN CHURCH, KZT, JOIN N2 MARBURG AND TURN RIGHT I INTO PORT SHEPSTONE RANK DIRECT AND RETURN.
	(THESE ARE PIC	CKING AND DROPPINGS).		
	ALTERNATIVE 1			
	MADLALA, MAN	SFIELD FARM, LAYNETTE ROAD, D178 MCHUNU STORE,	MBUMBAZI,	PADDOCK ROAD, TURN LEFT AT PLANGWENI, MATHANGE, TURN OFF NORTON FARM, NYANDEZULU TAXI RANK, PROCEED TREET TO PORT SHEPSTONE TAXI RANK DIRECT AND RETURN.
	ALTERNATIVE 2	<u>.</u>		
		MAFU, NO. 1 THINGWANA BRIDGE, MADWALENI, KWAMA		MZINDLE, KWA MAFU, NO1. THINGWANA BRIDGE, MADWALENI, ILWAY TRACKING TURN RIGHT P55 USING ROUTE STATE ON
	ALTERNATIVE 3	L.		
	OF GOD, SANG OSLO BEACH 0	WENI, BUYANI, CROSS IZOTSHA ROBOTS P55, FOSI, TUF I, OLSO BEACH 02, DAWN VIEW, SHIP WRECK, HOSPITA	RN LEFT MYC L, CORNER S	255 NYANDEZULU, KWANTAKA, BOMELA, KWATATA, ASSEMBLIES DLA, DRIVE INN, MC DONALD FARM, NASH GARAGE, BOBOYI RIVER, STREET, MCARTHUR STREET REYNOLD STREET, DENNIS INTO RIDER STREET INTO PORT SHEPSTONE TAXI RANK DIRECT

		<b>transport</b> Department: Transport Province of KwaZulu-Natal		GAZETTE LGKZNG47-2023-FEB REGION: ALL
1) 3)	Applicant: MJ S ID NO. 73030556		2) 4)	Gazette Number: LGKZNG47-2023-FEB Applicant Address: HOUSE NO F388 SECTION 6 MADADENI 2951
5)	Existing Licence ID NO. NOT APP	Be Holder: NOT APPLICABLE PLICABLE	6)	Existing Licence Holder Address: NOT APPLICABLE
7) 9)	Vehicle Type: M		8) 10)	<b>Operating Licence Number:</b> NOTAVAILABLE 1 X 15 (SEATED) + 0 (STANDING)
11)	Region: AMAJU	ВА		
12.1	2100F51205S210	057657 - NEWCASTLE TO VEREENIGING		
	AND TURN LEFT ENTER THE GEN APPROVED VEF	TO ROAD R34 TURN RIGHT TO R103 AND TURN LEF IGHERTZOG STREET TURN RIGHT WITH STADICITY / EENIGING TAXI RANK AND RETURN USING THE SAM	T TO R51 AND T AND TURN LEF	TO 34 KIRKLAND STREET AND TURN LEFT TO 31 ALLEN STREET FURN RIGHT TO ROAD N3 AND TURN LEFT R54 TO VEREENIGING IT TO UNION STREET AND TURN LEFT TO BEACON FIELD ENTER TO
12.2	FROM NEWCAS		T TO R34 ENTE	TO 34 KIRKLAND STREET AND TURN LEFT TO 31 ALLEN STREET R WITH BACK STREET FRANKFORT WITH RIGHT AND TURN RIGHT RN USING THE SAME ROUTE.
12.3	FROM NEWCAS			4 KIRKLAND STREET TURN LEFT TO 31 ALLEN STREET AND TURN JRN RIGHT WITH CILLERS STREET TO APPROVED VREDE TAXI
12.4	FROM NEWCAS	0057654 - NEWCASTLE TO MEMELSDORP TLE TAXI RANK EXIT VOLTREKKER STREET TURN LE EMEL TURN RIGHT WITH EELIFEES STREET TO APPF	FT TO 34 KIRK ROVED MEMEL	STREET TURN LEFT TO31 ALLEN STREET AND TURN LEFT TO SDORP TAXI RANK AND RETURN USING THE SAME ROUTE.
12.5	FROM NEWCAS STRAIGHT. TUR STRAIGHT TO C PROCEED STRA	N LEFT AT KIRKLAND STREET, TURN LEFT INTO ALLE HARLESTOWN ENTER LANGS NEL STREET AT VOLKF	EN STREET PRO RUST PROCEEI R543 ENTER V	REKKER STREET, TURN LEFT INTO ALLEN STREET PROCEED DCEED STRAIGHT, TURN LEFT NEAR RTI OFFICE ROAD PROCEED D STRAIGHT, TURN RIGHT AT DE KOCK STREET INTO R543, AN REBECK STREET AT WAKKERSTROOM, TURN LEFT AT KRUGER ITRAIGHT VIA DUIKERS DORP (MABLOLA)
12.6	2100F58201I410	057649 - NEWCASTLE TO PIET RETIET		
	AND TURN LEFT AMABOLA ENTE STREET AND TU	VOLKRUST ROAD N11 ROAD TO VOLKRUST WITH LA R WITH R543 TO PIET RETIEF ENTER WITH KRUGER IRN LEFT WITH MARK STREET ENTER INTO APPROVE	AINGSNEK STR STREET AND T	TO R34 KIRKLAND STREET AND TURN LEFT TO 31 ALLEN STREET EET AND TURN RIGHT TO ROAD R543 TO WAKKERSTROOM TO URN WITH WEST END STREET AND TURN LEFT WITH BRAND N PIET RETIEF AND RETURN USING THE SAME ROUTE.
12.7	FROM NEWCAS ENTER TO VOLM TO MARGEZON SCHWEPING ST	RUST WITH LAINGSNEK TO AMEEFOORT N11 ENTEF ENTER WITH R39 TURN RIGHT TO R17, TURN RIGHT	WITH SCHEPI TO R39 TO BE	O R34 KIRKLAND STREET AND TURN LEFT TO 31 ALLEN STREET NG STREET, TURN LEFT TO SYBRANDS VAN NIE KERK STREET R39 THAL TURN LEFT N17 ERMELO ROAD ENTER TO BETHAL IT TO CLER STREET TO APPROVED TAXI RANK TO BETHAL AND
12.8	FROM NEWCAS	AD VOLKRUST ENTER TO VOLKRUST WITH LAINGNE	EK STREET, TU	KIRKLAND STREET AND TURN LEFT TO 31 ALLEN STREET, TURN RN LEFT TO SAREL CILLIERS STREET AND TURN RIGHT INTO "URN RIGHT TO LAINGSNEK STREET RETURNING USING THE SAME
12.9	2100F58203DW1	0057647 - NEWCASTLE TO SECUNDA		
	TURN LEFT TO A RIGHT TO DANP TO BOUMANN S	IOIN N11 ROAD TO VOLKRUST ENTER TO VOLKRUST IENAAR STREET ROAD R23 ENTER TO STANDERTON	WITH LAINGSN WITH BOTHA	34 KIRKLAND STREET AND TURN LEFT TO 31 ALLEN STREET AND IEK STREET AND TURN LEFT TO JOUBERT STREET AND TURN STREET AND TURN RIGHT TO LOMBATH STREET AND TURN LEFT A LUTHULI STREET AND TURN LEFT TO SEOKODIBENG ENTER TO ROSSEAU RETURNING THE SAME ROUTE.
12.10	2100F58207B610	0057659 - NEWCASTLE TO AMERSFOORT		
	N11 ROAD TO V RANK AND RET	OLKRUST ENTER VOLKRUST WITH LAINGSNEK STRE JRN.		XIRKLAND STREET AND TURN LEFT TO 31 ALLEN STREET AND JOIN FOORT ENTER WITH SCHEDING STREET INTO APPROVED TAXI
12.11	FROM NEWCAS TO JOIN ROAD N STREET ROAD N WITH ANDRIES	VI1 TO VOLKRUST TO ENTER VOLKRUST WITH LAING R23ENTER STANDERTON WITH BOTHA STREET TURN PRETORIUS STREET AND RETURN USING THE SAME	SNEK STREET	4 KIRKLAND STREET AND TURN LEFT 31 ALLEN STREET AND TURN AND TURN LEFT TO JOUBERT AND TURN RIGHT TO DANPIENAAR Y STREET ENTER TO APPROVED STRANDERTON TAXI RANK EXIT
12.12	FROM MADADE PASS MAGISTRA STATION KARBO M2 NORTH LEFT	ATE OFFICE PROCEED TO TURN RIGHT AT INGAGANI OCHEM, TURN LEFT ENTER ROAD N11 AND TURN RIG TO RAILWAY STREET GERMISTON TAXI RANK AND I	E RIVER PROCI HT INTO ALLEI	SECTION 5 AND SECTION 2 TURN RIGHT TO MAJUBA COLLEGE EED TO MATUKUZA ROBOT PROCEED STRAIGHT TO RAILWAY N STREET TO NEWCASTLE LEFT R34 RIGHT R103 RIGHT N3 RIGHT
12.13	FROM NEWCAS	0058246 - MADADENI TO QWAQWA TLE TAXI RANK EXIT WITH VORTREKKER AND TURN I ROAD R34 AND TURN LEFT ON THE GRAVEL ROAD I RANK AND RETURN USING THE SAME ROUTE.	LEFT 34 KIRKL/ R722 AND TURI	AND STREET AND TURN LEFT TO 31 ALLEN STREET AND TURN N RIGHT R N5 AND TURN RIGHT TO MAPOI STREET AND LEFT TO

2	transport         Department:         Transport         Province of KwaZulu-Natal		GAZETTE LGKZNG47-2023-FEB REGION: ALL		
1)	Application Number: APP0150894	2)	Gazette Number: LGKZNG47-2023-FEB		
3)	Applicant: MM NGEMA ID NO. 7909115318086 Association: QOLOQOLO TAXI ASSOCIATION	4)	Applicant Address: P.O BOX 11321 QOLOQOLO 4200		
5)	Existing Licence Holder: NOT APPLICABLE ID NO. NOT APPLICABLE	6)	Existing Licence Holder Address: NOT APPLICABLE		
7)	Type of application: NEW OPERATING LICENCE	8)	Operating Licence Number: NOTAVAILABLE		
))	Vehicle Type: MINIBUS	10)	1 X 15 (SEATED) + 0 (STANDING)		
1)					
12.1	22066V2206LS10056319 - UMZINTO TO QOLOQOLO				
2.2	FROM APPROVED TAXI RANK LOAD AND PROCEED WITH P197 AND 22067A2206LS10056323 - PORT SHEPSTONE TO QOLOQOLO	PROCEED WITH	1P75 TO QOLOQOLO LOCATION.		
	FROM APPROVED TAXI RANK LOAD AND PROCEED WITH R102 PRO	CEED SPOELL B			
12.3	2206LS22066V10056333 - NOMOYI TO UMZINTO				
	FROM APPROVED TAXI RANK LOAD AND PROCEED WITH D955 TO LI	ELLOS DRIFT 5	PROCEED WITH D955 TO HELLOS TO UMZINTO TAXI RANK.		
2.4	2206LS2206LS00056318 - EMADUNGENI TO DURBAN.				
	FROM EMADUNGENI PICK UP PROCEED WITHI UMGAI ROAD PICK U TAXI RANK DROP OFF ONLY PROCEED WITH P22 PROCEED WITH P2 ISIPINGO THROUGH JOYNER ROAD PROCEED WITH M35 DROP OFF BACK TO N2 FREEWAY PROCEED WITH M4 FREEWAY TO WARWICK	23 ROAD VIA SC ONLY PROCEE	OTBURGH DROP OFF ONLY PROCEED WITH N2 FREEWAY VIA D WITH M35 DROP OFF ONLY PROCEED WITH PROSPECTON ROA		
2.5	2206LS2206LS00056320 - DURBAN TO QOLOQOLO.				
	FROM APPROVE TAXI RANK LOAD AND PROCEED WITH M4 PROCEE LOCATION.	ED WITH N2 SOL	ITH AND PROCEED WITH P197 TO P75 AND QOLOQOLO GET TO		
2.6	2206LS2206LS00056322 - TURTON TO QOLOQOLO.				
	FROM APPROVED TAXI RANK LOAD AND PROCEED TO SPOFU ROAD	D PROCEED WIT	TH LELLOS DRIFT 5 TO QOLOQOLO LOCATION.		
2.7	2206LS2206LS00056324 - DURBAN TO NOMOYI FROM APPROVED TAXI RANK LOAD AN PROCEED N2 SOUTH AND PI	ROCEED WITH N	M4 PROCEED N2 SOUTH AND PROCEED WITH P197 TO P75 AND		
2.8	PROCEED WITH LELLOS DRIFT 5 TO D955 TO NOMOYI LOCATION. 2206LS2206LS00056325 - DURBAN TO EMADUNGENI				
	FROM APPROVED TAXI RANK LOAD AND PROCEED WITH M4 PROCE TO MADUNGENI ROAD TO MADUNGENI AREA.	EED WITH N2 SC	OUTH PROCEED WITH P197 TO P75 PROCEED WITH UMGAI ROAD		
2.9	2206LS2206LS00056328 - DADENI TO DURBAN				
	FROM APPROVED TAXI RANK LOAD AND PROCEED WITH D955 PROD DURBAN TO WARWICK AVENUE.	CEED LELLOS D	RIFT TO P75 PROCEED WITH N2 NORTH PROCEED WITH M4		
2.10	2206LS2206LS00056329 - HYMAN TO TURTON				
	FROM APPROVED TAXI LOAD PROCEED WITH LELLOS DRIFT 5 PRO	CEEWD WITH SI	POFU ROAD TO TURTON LOCATION.		
2.11	FROM APPROVED TAXI RANK LOAD PROCEED WITH LELLOS DRIFT 2206LS2206LS00056331 - LELLOS DRIFT TO DURBAN	5 TO SPOFU RO	AD PROCEED TO TURTON LOCATION.		
		PROCEED WITH	D955 BHOBHWENI LOATION PROCEED TO R102 PROCEED WITH		
2.12	N2 FREEWAY PROCEED WITH M4 TO WARWICK TAXI RANK.	PROCEED WITH	D955 BHOBHWENI LOATION PROCEED TO R102 PROCEED WITH		
2.12	N2 FREEWAY PROCEED WITH M4 TO WARWICK TAXI RANK.				
2.12 2.13	N2 FREEWAY PROCEED WITH M4 TO WARWICK TAXI RANK.         2206LS2206LS00056332 - EMADUNGENI TO UMGOHA         FROM APPROVED TAXI RANK LOAD AND PROCEED WITH MADUNGE				
2.12	N2 FREEWAY PROCEED WITH M4 TO WARWICK TAXI RANK.         2206LS2206LS00056332 - EMADUNGENI TO UMGOHA         FROM APPROVED TAXI RANK LOAD AND PROCEED WITH MADUNGE	NI ROAD PROC	EED WITH P75 TO P197 PROCEED TO UMHOHA TAXI RANK.		
2.12	N2 FREEWAY PROCEED WITH M4 TO WARWICK TAXI RANK.         2206LS2206LS00056332 - EMADUNGENI TO UMGOHA         FROM APPROVED TAXI RANK LOAD AND PROCEED WITH MADUNGE         2206LS2206SH10056326 - QOLOQOLO TO SCOTTBURGH         FROM APPROVED TAXI RANK LOAD PROCEED WITH P75 PICK UP PF         TAXI RANK.	NI ROAD PROC	EED WITH P75 TO P197 PROCEED TO UMHOHA TAXI RANK.		
2.12  2.13  2.14  2.15	N2 FREEWAY PROCEED WITH M4 TO WARWICK TAXI RANK.         2206LS2206LS00056332 - EMADUNGENI TO UMGOHA         FROM APPROVED TAXI RANK LOAD AND PROCEED WITH MADUNGE         2206LS2206SH10056326 - QOLOQOLO TO SCOTTBURGH         FROM APPROVED TAXI RANK LOAD PROCEED WITH P75 PICK UP PF         TAXI RANK.         2206SH2206LS10056327 - SCOTTBURGH TO QOLOQOLO         FROM APPROVED TAXI TRANK LOAD PROCEED WITH P23 TO P22 PF	NI ROAD PROC	EED WITH P75 TO P197 PROCEED TO UMHOHA TAXI RANK. 2197VIA UMZINTO PROCEED WITH P22 TO P23 TO SCOTTBURGH		
2.12 2.13 2.14 2.15	N2 FREEWAY PROCEED WITH M4 TO WARWICK TAXI RANK.         2206LS2206LS00056332 - EMADUNGENI TO UMGOHA         FROM APPROVED TAXI RANK LOAD AND PROCEED WITH MADUNGE         2206LS2206SH10056326 - QOLOQOLO TO SCOTTBURGH         FROM APPROVED TAXI RANK LOAD PROCEED WITH P75 PICK UP PF         TAXI RANK.         2206SH2206LS10056327 - SCOTTBURGH TO QOLOQOLO         FROM APPROVED TAXI TRANK LOAD PROCEED WITH P23 TO P22 PF	NI ROAD PROC	EED WITH P75 TO P197 PROCEED TO UMHOHA TAXI RANK. 2197VIA UMZINTO PROCEED WITH P22 TO P23 TO SCOTTBURGH		
2.12  2.13  2.14	N2 FREEWAY PROCEED WITH M4 TO WARWICK TAXI RANK.         2206LS2206LS00056332 - EMADUNGENI TO UMGOHA         FROM APPROVED TAXI RANK LOAD AND PROCEED WITH MADUNGE         2206LS2206SH10056326 - QOLOQOLO TO SCOTTBURGH         FROM APPROVED TAXI RANK LOAD PROCEED WITH P75 PICK UP PF         TAXI RANK.         2206SH2206LS10056327 - SCOTTBURGH TO QOLOQOLO         FROM APPROVED TAXI RANK LOAD PROCEED WITH P75 PICK UP PF         TAXI RANK.         2206SH2206LS10056327 - SCOTTBURGH TO QOLOQOLO         FROM APPROVED TAXI TRANK LOAD PROCEED WITH P23 TO P22 PF         2209WC22066V10055990 - QOLOQOLO TO UMZINTO.         FROM QOLOQOLO TAXI RANK PICK UP AND PROCEED WITH ROAD F	NI ROAD PROC	EED WITH P75 TO P197 PROCEED TO UMHOHA TAXI RANK. 2197VIA UMZINTO PROCEED WITH P22 TO P23 TO SCOTTBURGH 2197 TO P75 TO QOLOQOLO LOACTION.		



Department: Transport **Province of KwaZulu-Natal** 

#### GAZETTE LGKZNG47-2023-FEB

**REGION: ALL** 

FROM QOLOQOLO TAXI RANK PICK UP AND PROCEED WITH P197 ROAD, FROM P19 TO N2 FREEWAY PROCEEDING TO DURBAN JOYNER ROAD DROP OFF ONLY PROCEED TO M35 ROAD DROP OFF ONLY PROCEED WITH PROSPECTON ROAD JOINING OLD MAIN ROAD ISIPINGO JOINING M35 DROP OFF ONLY PROCEED TO R102 DROP OFF ONLY PROCEED WITH HIMALAYA ROAD DROP OFF ONLY PROCEED TO M4 FREEWAY TO DURBAN RANK IN WARWICK AVENUE AND RETURN USING M4 FREEWAY BACK TO N2 DIRECT AND RETURN TO KWA QOLOQOLO.
2209WC2206LS00055995 - NOMOYI TO DURBAN
FROM NOMOYI /SNAGQU PICK UP AND PROCEED WITH D955 ROAD PICK UP PROCEED WITH LELLOS DRIFT 5 PICK UP A PROCEED WITH ROAD P75 PICK UP AND PROCEED WITH ROAD P197 INTO UMZINTO TAXI RANK, DROP OFF ONLY WITH ROAD P22 JOIN P23 ROAD INTO SCOTTBURGH TAXI RANK DROP OFF ONLY PROCEED WITH N2 FREEWAY INTO ISIPINGO DROP OFF ONLY, PROCEED WITH JOYNER ROADE DROP OFF ONLY PROCEED WITH M35 DROP OFF ONLY, CROSS PROSPECTON ROAD WITH RANA ROAD DROP OFF ONLY PROCEED WITH M35 DROP OFF ONLY CROSS PROSPECTON ROAD WITH RANA ROAD DROP OFF ONLY PROCEED.
2209WC2209WC00055992 - QOLOQOLO TO TURTON
FROM QOLOQOLO PROCEED WITH P75 PICK UP AND PROCEED WITH LELLOS DRIFT 5 PICK UP PROCEED WITH SPOFU ROAD PICK UP AND PROCEED TO TURTON RANK AND LOAD BACK TO QOLOQOLO.

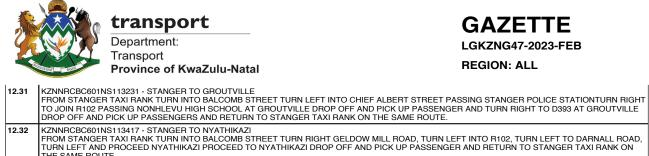
		transport		GAZETTE		
Q		Department:		LGKZNG47-2023-FEB		
4		Transport Province of KwaZulu-Natal		REGION: ALL		
1)	Application Nur	nber: APP0150895	2)	Gazette Number: LGKZNG47-2023-FEB		
3)	Applicant: EN Z ID NO. 64010809 Association: NY		4)	Applicant Address: PO BOX 43 PORT SHEPSTONE 4240		
5)	Existing Licence ID NO. NOT APP	e Holder: NOT APPLICABLE 'LICABLE	6)	Existing Licence Holder Address: NOT APPLICABLE		
7)	Type of applicat	tion: NEW OPERATING LICENCE	8)	Operating Licence Number: NOTAVAILABLE		
9)	Vehicle Type: M		10)	1 X 15 (SEATED) + 0 (STANDING)		
11)	Region: UGU-O	GWINI				
12.1	22067A22067A0	0054999 - NYANDEZULU TO PORT SHEPSTONE				
	NDUMENI FARM PROCEED TO P	I TURN OFF DIP TANK, WESELI, BHULUNGA, THAFENI K ORT SHEPSTONE USING PARAGRAPH 01 DIRECT AND	WAHLONGW	TORE ROAD A442, MAPHUMULO, NKOMO, DLANGENI ESIKHALENI, A, BHEQU, BRIDGE, INSINGIZI SCHOOL D1055 BACK TO P55 INDEZULU P55 PROCEED TO PORT SHEPSTONE TURN RIGHT TO 'URN AROUND PROCEED AND JOIN P55 TO PORT SHEPSTONE TAXI		
12.2	22067A22067A0	0055002 - ESIGQONGWENI TO PORT SHEPSTONE				
	STORE, MDLUN	GWANA, SANGWENI, RANK, BETINIA, SPORT GROUND MEMEZI, NORWEGIAN CHURCH, KZT JOIN N2 MARBUF	, KLUSNER FÅ	BOMELA CHURCH, FAITH MISSION, KWATATA, NQOKO BOTTLE RM SETTLEMENT STORE, TURN LEFT IZOTSHA ROBOTS, ZEST, RIGHT INTO MANDELA DRIVE, BATES, PORT SHEPSTONE TAXI		
12.3	22067A2206EZ00055003 - ESIGQONGWENI TO MARGATE					
	BOTTLE STORE KWAFOSI, SOUT PARK DROP OF SANDS, TURN R	, MDLUNGWANA, SANGWENI RANK, BETINA SPORT GF TH COAST MALL, JOIN R620. SHELLY BEACH BUS STO F, FEDERATED TIMBERS, MANABA, LUCKY LOMATI, MI	ROUND, KLUSI P, UNION MOT DAS, TURN LE	ITAKA, BOMELA CHURCH, FAITH MISSION, KWATATA, NQOKO NER FARM SETTLEMENT STORE, GO THROUGH IZOTSHA ROBOTS, TORS, ST MITCHEL, UVONGO BUS STOP, DOUGLAS MITCHEL, BIRD EFT AT ROBOT INTO MARINE DRIVE, MARGATE HOTEL, MARGATE SAPS, AND TURN LEFT INTO R620 TO MARGATE TAXI RANK		
12.4	2206EZ2206EZ00055001 - SANGWENI TO MARGATE					
		NI TAXI RANK TURN LEFT TO ROAD D1014, MZOTHO P RN AROUND TO P55 TOWARDS, MARGATE DIRECT ANI		GUMBI, MTOLO PICK UP, NKOSI NDWALANE, IZOTSHA RIVER		
12.5	2206F42206EZ00	0055000 - NYANDEZULU TO MARGATE				
	TAXI RANK, BET UNION MOTORS	HANI SPORT GROUND, BUYANI, CROSS ROBOTS P55,	FOSI, SHELLY JGLAS MITCH	LEMBE FLUSNERS FARM, STAND PIPE, MSIKABA A2410, SANGWENI / BEACH BUS STOP, TURN RIGHT AND JOIN R620. PICK & PAY, EL BIRD PARK DROP OFF, FEDERATED TIMBERS, MANABA, LUCKYS		
12.6	2206LS22067A10	0054998 - GUGULETHU TO PORT SHEPSTONE				
	CHURCH, FAITH SETTLEMENT S	I CHÚRCH, KWATAŤA, NQOKÓ BOTTLE STORE, MDĽUN TORE, TURN LEFT IZOTSHA ROBOTS, ZEST, APOSTOD	IGWANA, SAN DEN, MEMEZI,	) P55 NORTON FARM. NYANDEZULU RANK, KWANTAKA, BOMELA GWENI RANK, BETENIA, SPORT GROUND, FLUSNER FARM NORWEGIAN CHURCH, KZT, JOIN N2 MARBURG AND TURN RIGHT T INTO PORT SHEPSTONE RANK DIRECT AND RETURN.		
	(THESE ARE PIC	CKING AND DROPPINGS).				
	ALTERNATIVE 1					
	MADLALA, MAN	SFIELD FARM, LAYNETTE ROAD, D178 MCHUNU STORE	E, MBUMBAZI,	5 PADDOCK ROAD, TURN LEFT AT PLANGWENI, MATHANGE, TURN OFF NORTON FARM, NYANDEZULU TAXI RANK, PROCEED TREET TO PORT SHEPSTONE TAXI RANK DIRECT AND RETURN.		
	ALTERNATIVE 2					
		MAFU, NO. 1 THINGWANA BRIDGE, MADWALENI, KWAN		MZINDLE, KWA MAFU, NO1. THINGWANA BRIDGE, MADWALENI, AILWAY TRACKING TURN RIGHT P55 USING ROUTE STATE ON		
	ALTERNATIVE 3					
	OF GOD, SANG OSLO BEACH 01	NENI, BUYANI, CROSS IZOTSHA ROBOTS P55, FOSI, TU I, OLSO BEACH 02, DAWN VIEW, SHIP WRECK, HOSPIT	JRN LEFT MYO AL, CORNER S	P55 NYANDEZULU, KWANTAKA, BOMELA, KWATATA, ASSEMBLIES DLA, DRIVE INN, MC DONALD FARM, NASH GARAGE, BOBOYI RIVER, STREET, MCARTHUR STREET REYNOLD STREET, DENNIS INTO RIDER STREET INTO PORT SHEPSTONE TAXI RANK DIRECT		

	<b>transport</b> Department:         Transport         Province of KwaZulu-Natal		GAZETTE LGKZNG47-2023-FEB REGION: ALL
)	Application Number: APP0150899	2)	Gazette Number: LGKZNG47-2023-FEB
5)	Applicant: GS NDLOVU ID NO. 7403015343089 Association: IZINGOLWENI TAXI OWNERS ASSOCIATION	4)	Applicant Address: BOX 432 MARGATE
i)	Existing Licence Holder: NOT APPLICABLE ID NO. NOT APPLICABLE	6)	4275 <b>Existing Licence Holder Address:</b> NOT APPLICABLE
7)	Type of application: NEW OPERATING LICENCE	8)	Operating Licence Number: NOTAVAILABLE
€)  1)	Vehicle Type: MINIBUS Region: UGU-OGWINI	10)	1 X 15 (SEATED) + 0 (STANDING)
2.1	21008S21004R10050684 - IZINGOLWENI TO DURBAN FROM APPROVED TAXI RANK IN IZINGOLWENI, TURN LEFT INTO RANK. OFFLOAD, LOAD AND RETURN ALONG THE FORWARD RC 21008S21008S00050687 - IZINGOLWENI TO EDEN STORE		LEFT INTO M4. PROCEED ALONG M4 TO DURBAN APPROVED TAX
2.2		PROVED TAXI RANK	K. OFFLOAD, LOAD AND RETURN ALONG THE FORWARD ROUTE II
2.3	21008S21008S00050709 - IZINGOLWENI RURAL TO HARDING FROM IZINGOLWENI TAXI RANK TURN LEFT TO N2-22.PROCEED FORWARD ROUTE IN REVERSE.	ALONG N2-22 INTC	) HARDING TAXI RANK.OFFLOAD, LOAD AND RETURN ALONG THE
2.4	FROM IZINGOLWENI TAXI RANK TAKE P284 AND TURN LEFT TO F	P732 AND STRAIGH	IT TO MARGATE TAXI RANK AND RETURN ALONG THE SAME
2.5	21008S21008S00050736 - IZINGOLWENI TO ORIBI FLATS FROM IZINGOLWENI TAXI RANK TURN TO N2-22 ORIBI FLATS AN		THE SAME ROUTE
2.6	21008S21008S00050769 - IZINGOLWENI TO THONJENI / MAHLAB/	ATHINI.	IONJENI / MAHLABATHINI AND RETURN ALONG THE SAME ROUTE
2.7	21008S21008S00050773 - IZINGOLWENI TO THUNGWA TAXI RAN FROM IZINGOLWENI TAXI RANK TURN LEFT TO N2-22, TURN RIG	К.	HUNGWA TAXI RANK. OFFLOAD, LOAD AND RETURN ALONG THE
2.8	FORWARD ROUTE IN REVERSE. 21008S2100HE10050765 - IZINGOLWENI TO PORT SHEPSTONE TA FROM IZINGOLWENI TAXI RANK TAKE P284, THEN TURN LEFT TO THE SAME ROUTE.		THROUGH TO PORT SHEPSTONE TAXI RANK AND RETURN ALONG
2.9	22064C2206LS10050681 - IZINGOLWENI TO CHIBINI	D P284,INTO N2,TUF	RN LEFT INTO P58, TO CHIBINI TAXI RANK. OFF LOAD, LOAD AND
2.10			

Applicant: PNG   D NO. 69052703	ber: APP0150911 MBATHA	2)	
I <b>D NO</b> . 69052703	ИВАТНА		Gazette Number: LGKZNG47-2023-FEB
		4)	Applicant Address: P O BOX 809 LADYSMITH KWAZULU NATAL 3370
Existing Licence ID NO. NOT APP	Holder: NOT APPLICABLE LICABLE	6)	Existing Licence Holder Address: NOT APPLICABLE
Type of applicati	on: NEW OPERATING LICENCE	8)	Operating Licence Number: LGKZN0303000038
Vehicle Type: M	NIBUS	10)	1 X 15 (SEATED) + 0 (STANDING)
Region: UTHUKE	ELA		
A INBOUND: FRC INTO HELPMEKA ROAD, TURN LEF LEFT INTO CRAW INTO MURCHISO LYELL STREET T B. OUTBOUND: I CRASHSHAW RC	IM EZAKHENI TAXI RANK AT SHAKA STREET, ALONG SHAI AR ROAD LOAD AND OFFLOAD INTO DANSKRAAL LOAD / T INTO THOMPSON ROAD INTO ILLING ROAD LOAD AND VSHAW ROAD INTO LYEEL STREET, TURNRIGHT INTO LYE N STREET OFFLOAD ALONG MURCHISON TURN LEFT INT AXI RANK. FROM LYELL STREET TAXI RANK TURN LEFT INTO QUEEI DAD ALONG CRAWSHAW ROAD INTO NEWCASTLE ROAD DAD TURN RIGHT INTO P323 ROAD ALONG P325 ROAD TI OM EZAKHENI D SECTION BUS TERMINUS STIMELA ROA	KA STREET AND OFFLO DFFLOAD / CLL STREE TO KING ST N STREET, ALONG NE JRN RIGHT	TURN INTO P325 LOAD AND OFFLOAD,ALONG P325 TURN LEFT AD,ALONG HELPMEKAAR ROAD TURN LEFT INTO NEWCASTLE ALONG ILLING ROAD TURN RIGHT INTO ALFRED STREET TURN T TAXI RANK.OR PROCEED ALONG ALFRED STREET,TURN LEFT REET TURN LEFT INTO LYELL STREET AND TURN RIGHT INTO TURN RIGHT INTO LYELL STREET ALONG LYEEL STREET INTO WCASTLE ROAD TURN RIGHT INTO HELPMEKAAR ROAD ALONG INTO SHAKA STREET IN EZAKHENI TAXI RANK
	2202DH2202DH0 A INBOUND: FRC INTO HELPMEKA ROAD, TURN LEF LEFT INTO CRAW INTO MURCHISO LYELL STREET T B. OUTBOUND: FR CRASHSHAW RC HELPMEKAAR RC ROUTE TWO A. INBOUND : FR	2202DH2202DH00053442 - EZAKHENI TO LADYSMITH/LYELL STREET TAXI A INBOUND: FROM EZAKHENI TAXI RANK AT SHAKA STREET, ALONG SHAF INTO HELPMEKAAR ROAD LOAD AND OFFLOAD INTO DANSKRAAL LOAD A ROAD, TURU LEFT INTO THOMPSON ROAD INTO ILING ROAD LOAD DA LEFT INTO CRAWSHAW ROAD INTO LYEEL STREET, TURNRIGHT INTO LYE INTO MURCHISON STREET OFFLOAD ALONG MURCHISON TURN LEFT INT LYELL STREET TAXI RANK. B. OUTBOUND: FROM LYELL STREET TAXI RANK TURN LEFT INTO QUEEN CRASHSHAW ROAD ALONG CRAWSHAW ROAD INTO NEWCASTLE ROAD HELPMEKAAR ROAD TURN RIGHT INTO P323 ROAD ALONG P325 ROAD TU ROUTE TWO	2020DH2202DH00053442 - EZAKHENI TO LADYSMITH/LYELL STREET TAXI RANK ROL 2002DH2202DH00053442 - EZAKHENI TO LADYSMITH/LYELL STREET TAXI RANK ROL A INBOUND: FROM EZAKHENI TAXI RANK AT SHAKA STREET,ALONG SHAKA STREET INTO HELPMEKAAR ROAD LOAD AND OFFLOAD INTO DANSKRAAL LOAD AND OFFLO ROAD,TURN LEFT INTO THOMPSON ROAD INTO ILLING ROAD LOAD AND OFFLOAD / LEFT INTO CRAWSHAW ROAD INTO LYEEL STREET,TURNRIGHT INTO LYELL STREE INTO MURCHISON STREET OFFLOAD ALONG MURCHISON TURN LEFT INTO KING ST LYELL STREET TAXI RANK. B. OUTBOUND: FROM LYELL STREET TAXI RANK TURN LEFT INTO QUEEN STREET, CRASHSHAW ROAD ALONG CRAWSHAW ROAD INTO NEWCASTLE ROAD ALONG NE HELPMEKAAR ROAD ALONG CRAWSHAW ROAD ALONG P325 ROAD TURN RIGHT ROUTE TWO A. INBOUND : FROM EZAKHENI D SECTION BUS TERMINUS STIMELA ROAD ALONG S

		<b>transport</b> Department: Transport Province of KwaZulu-Natal		GAZETTE LGKZNG47-2023-FEB REGION: ALL
1)	Application Nun	<b>1ber:</b> APP0150924	2)	Gazette Number: LGKZNG47-2023-FEB
- /	Applicant: PM N ID NO. 84021957 Association: ST		4)	Applicant Address: P OP BOX 4555 KWADUKUZA 4450
	Existing Licence ID NO. NOT APP	• Holder: NOT APPLICABLE ·LICABLE	6)	Existing Licence Holder Address: NOT APPLICABLE
7)	Type of applicat	ion: NEW OPERATING LICENCE	8)	Operating Licence Number: NOTAVAILABLE
	Vehicle Type: M	INIBUS	10)	1 X 15 (SEATED) + 0 (STANDING)
11)	Region: ILEMBE			
12.1	FROM STANGER GLEDOWMILL R PASS MTUNZINI PROCEED AND	OAD, TURN LEFT INTO R102 PASSING MANDINI ,GINGINDL , PASS EMPANGENI USING R102 JOIN N2 TO MTUBATUBA I	OVU AND PASS HLU DROP OF	EET, TURN LEFT INTO BALCOMB STREET, TURN RIGHT INTO TURN LEFT INTO R66, TURN RIGHT INTO R102 TO MTHUNZINI, HLUWE, PASS MKHUZE, TURN RIGHT INTO P522/1 PASS JOZINI F PASSENGERS PROCEED AND JOIN R22, PROCEED UNTIL ASSENGERS AND BACK TO STANGER TAXI RANK)
12.2	FROM STANGEF ROAD, TURN RIG SHAKASKRAAL SIZANI SCHOOL PROCEED AND PICK UP PASSE CALTEX GARAG TO STANGER T PASS UMHLALI	SHT INTO R102 PASS NTSHAWINI, MELLVILLE, GROUTVILL RAILWAY STATION (PICK AND DROP) PROCEED AND TUR PASS SHELL GARAGE, PASS SALT ROCK HOTEL, JOIN DC FURN RIGHT INTO COMPENSATION BEACH BOULEVARD R NGERS), RETURN USING COMPENSATION BEACH ROAD, - E PROCEED TO A TRAFFIC CIRCLE AND TURN LEFT INTO I XI RANK USING BALLITO DRIVE TURN LEFT TO JOIN N2 PF	E START F IN LEFT IN DLPHIN CF OAD PRO TURN LEF BALLITO E ROCEED T ALBERT LU	RN LEFT INTO BALCOMB STREET, TURN RIGHT INTO GLEDOWMILL PICKING UP AND DROPPING OFF AT ETETE PROCEED TO TO SALT ROCK ROAD CROSS N2 FREEWAY PROCEED PASS REESCENT ROAD, JOIN OCEAN DRIVE, JOIN DOLPHIN CRESCENT CEED AND TURN INTO TAXI STOP NEXT TO SPAR (DROP OFF AND T TO JOIN HAWKINS ROAD, LEFT INTO BALLITO DRIVE PASS IUSINESS PARK (DROP OFF AND PICK UP PASSENGERS) RETURN URN LEFT TO JOIN SALT ROCK ROAD, TURN RIGHT TO JOIN R102 ITHULI STREET, TURN RIGHT INTO BALCOMB STREET AND TURN
12.3		0191820 - STANGER TO PIETERMARITZBURG.	-	
	STREET, TURN	RIGHT INTO MAHTMA GHANDI STREET WHICH BECOMES A WITH R74 PROCEED AND TURN LEFT INTO R33 PROCEED	LBERT LU PASSING BECOMIN	ET, TURN RIGHT INTO BALCOMB STREET, TURN LEFT INTO CATO ITHULI STREET, JOIN R74, PASS MAPHUMULO, PASS KRANSKOP SEVEN OAK, PASS NEW HANOVER PROCEED WITH R33 AND TURN G CHURCH STREET TURN LEFT TO PIETERMARITZBURG TAXI SAME ROUTE).
12.4	22027Q2206W10	0191815 - STANGER TO DARNALL		
	GLEDOWMILL R	OAD, TURN LEFT INTO R102 TURN LEFT INTO D159 CROSS	<b>RAILWAY</b>	EET, TURN LEFT INTO BALCOMB STREET, TURN RIGHT INTO BRIDGE (PICK AND DROP PASSENGERS) PROCEED AND TURN ASSENGERS AT THE CORNER OF NALLAH AND SAMARDEE ROAD
12.5	22027Q2209QU1	0191818 - STANGER TO MANDENI.		
	ROAD, TURN LE PROCEED AND	FT TO JOIN R102 PROCEED PASSING NEWGEUDELAND, D	ARNAL, ZI E SET OF F	RN LEFT INTO BALCOMB STREET, TURN RIGHT INTO GLEDOWMILL NKWAZI, FORT PEARSON TUGELA, TURN LEFT TO JOIN D258 30BOTS, PROCEED AND TURN LEFT INTO MANDENI TAXI RANK, NG THE SAME ROUTE.
12.6	22027Q220HJ00	197122 - STANGER TO BALLITO BAY.		
	ROAD, TURN RIG SHAKASKRAAL SIZANI SCHOOL PROCEED AND PICK UP PASSE CALTEX GARAG TO STANGER T PASS UMHLALI LEFT INTO STAN	3HT INTO R102 PASS NTSHAWINI, MELLVILLE, GROUTVILL RAILWAY STATION (PICK AND DROP) PROCEED AND TUR PASS SHELL GARAGE, PASS SALT ROCK HOTEL, JOIN DC TURN RIGHT INTO COMPENSATION BEACH BOULEVARD R NGERS), RETURN USING COMPENSATION BEACH ROAD, E PROCEED TO A TRAFFIC CIRCLE AND TURN LEFT INTO I XI RANK USING BALLITO DRIVE TURN LEFT TO JOIN N2 PF OCLICE STATION, PASS STANGER POLICE STATION JOIN A IGER TAXI RANK (DROP OFF AND PICK UP PASSENGERS)	E START F IN LEFT IN DLPHIN CF OAD PRO TURN LEF BALLITO E ROCEED T ALBERT LU	IN LEFT INTO BALCOMB STREET, TURN RIGHT INTO GLEDOWMILL PICKING UP AND DROPPING OFF AT ETETE PROCEED TO TO SALT ROCK ROAD CROSS N2 FREEWAY PROCEED PASS IESCENT ROAD JOIN OCEAN DRIVE, JOIN DOLPHIN CRESCENT CEED AND TURN INTO TAXI STOP NEXT TO SPAR (DROP OFF AND TO JOIN HAWKINS ROAD, LEFT INTO BALLITO DRIVE PASS IUSINESS PARK (DROP OFF AND PICK UP PASSENGERS) RETURN URN LEFT TO JOIN SALT ROCK ROAD, TURN RIGHT TO JOIN R102 ITHULI STREET, TURN RIGHT INTO BALCOMB STREET AND TURN
12.7	FROM STANGER STATION JOIN F		IT INTO NT	HEF ALBERT STREET PROCEED STANGER PASSING POLICE SHAWINI AREA THEN LEFT AT MAGANGA COTTAGE TO DROP AND
12.8	FROM STANGER			2, TURN LEFT BEFORE PASSING GROUTVILLE HIGH SCHOOL THEN GERS AND RETURN TO STANGER TAXI RANK ON THE SAME
12.9	FROM STANGER MILL ROAD PAS	SING GLEDOW SUGAR MILL DROP OFF PASSENGERS TO (	GLEDOW N	LEDOW MILL ROAD CROSS R102 THEN PROCEED ALONG GLEDOW MINI MARKET AND DROP OFF AND PICK UP PASSENGERS RS AND RETURN TO STANGER TAXI RANK IN THE SAME ROUTE.
12.10	FROM STANGER PROCEED TO B	YTHEDALE BEACH TO DROP OFF AND PICK UP PASSENG		OW MILL ROAD TURN LEFT INTO R102 TURN RIGHT INTO R74 RETURN TO STANGER TAXI RANK ON THE SAMEROUTE.
12.11	FROM STANGER	IS112456 - STANGER TO NEWGEELERLAND I TAXI RANK LEFT BALCOMB STREET, TURN RIGHT TO GLE ND DROP OFF AND PICK UP PASSENGERS AND RETURN T		

		<b>transport</b> Department: Transport Province of KwaZulu-Natal	GAZETTE LGKZNG47-2023-FEB REGION: ALL
2.12	FROM STANGER MAHATMA GANI INTO SHAKAVILI	DI ROAD TURN RIGHT INTO CATO STREET /	EET TURN LEFT INTO GLEDOW MILL RAOD TURN RIGHT INTO KING SHAKA, TURN LEFT INTO ALONG SHAKAVILLE, DROP OFF PASSENGER AND PICK UP TURN LEFT TO BAUHINIA RIGHT T TO MDIMA RIGHT TO MAFAVUKE, RIGHT TO NOBAMBA RIGHT TO MFECANE AND DROP RT TAXI RANK ON THE SAME ROUTE.
2.13	FROM STANGER	IS112518 - STANGER TO LINDELANI R TAXI RANK RIGHT INTO BALCOMB STREE O LINDELANI ROAD DROP OFF AND PICK U	T LEFT INTO GLEDMILL ROAD, TURN RIGHT INTO KING SHAKA PROCEED INTO DOESBURG IP PASSENGERS AND RETURN TO STANGER TAXI RANK ON THE SAME ROUTE.
2.14	FROM STANGER		T LEFT INTO GLEDOMILL ROAD, TURN RIGHT INTO KING SHAKA ROAD PROCEED ALONG LA PASS EMPUMELELO CLINIC LEFT INTO DORINGKOP DROP AND PICK UP PASSENGERS AOUTE.
2.15	FROM STANGER GROUTVILLE CL	INIC PASS ALDENVILLE PRIMARY SCHOOL	IILL ROAD, TURN RIGHT INTO R102 PROCEED ALONG R102,, TURN LEFT AND PASS PASS THE CHARLOTEDALE RAILWAY STATION, TURN LEFT TO CHARLOTEDALE INFORMAL URN TO STANGER TAXI RANK ON THE SAME ROUTE.
2.16	FROM STANGER RIGHT TO R102	PASSING CRANBROOK ROAD PROCEED AL	LEFT TO CHIEF ALBERT STREET PROCEED PASSING STANGER POLICE STATION, TURN LONG CRANBOOK ROAD AND PASS ZILUNGISELE PRIOMARY SCHOOL AND MGIGIMBE DK PICK AND DROP PASSENGERS AND RETURN TO STANGER TAXI RANK ON THE SAME
2.17	FROM STANGER NOKUKHANYA L		REET AND LEFT TO ALBERT LUTHULI STREET JOIN R102 PROCEED AND TURN RIGHT TO TURN LEFT AT THE T JUNCTION PASS THE GRAVE YARD AT MELANDA TO DROP OF AND ANK ON THE SAME ROUTE.
2.18	FROM STANGER STRAIGHT UNTI FREEWAY, TUR	L YOU JOIN N2 SOUTH FREEWAY PROCEED	IN, RIGHT TO GLEDOW MILL ROAD, LEFT TO R102 TURN RIGHT TO JOIN R74 PROCEED D AND TURN TO THE FIRST LEFT TURN OFF, TURN RIGHT TO D226 AND CROSS OVER N2 IG B&B TO ETHEMBENI TWO DROP OFF AND PICK UP PASSENGERS AND RETURN TO
2.19	FROM STANGER STATION TURN	RIGHT TO JOIN R102 TURN LEFT TINLEY M	TURN LEFT INTO CHIEF ALBERT LUTHULI STREET PROCEED PASSING STANGER POLICE ANOR ROAD PASS UNDERNEATH THE BRIDGE PROCEED STRAIGHT TO TINLEY MANOR RETURN TO STANGER TAXI RANK ON THE SAME ROUTE.
2.20	FROM STANGER	T TO R34 TURN RIGHT TO UNNAMED ROAI	EET TURN RIGHT TO GLEDOW MILL TURN LEFT TO R102 NORTH, PROCEED STRAIGHT D AFTER MAXWELL TURN RIGHT TO COMMERCIAL ROAD AND TURN RIGHT INTO S AND RETURN TO STANGER TAXI RANK ON THE SAME ROUTE.
2.21	FROM STANGER JOIN N2 NORTH	FREEWAY PASS MTHUNZINI TOLL PLAZA,	T TURN RIGHT INTO GLEDOW MILL ROAD LEFT INTO R102 RIGHT INTO R74 PROCEED TO PROCEED UNTIL TURN RIGHT TO JOIN TO JOIN R618 TURN LEFT TO INYATHI ROAD AND D PICK UP RETURN TO STANGER TAXI RANK ON THE SAME ROUTE.
2.22	FROM STANGER INTO R74 PASS TURN LEFT TO (	STANGER KEARSENEY, DROP OFF PASSE	NDUBE TREET TURN LEFT TO GLEDOW MILL TURN RIGHT INTO KING SHAKA STREET TURN LEFT NGERS PASS KWANYONGO SPAZA SHOP AT MADUNDUBE AND DROP OF PASSENGERS E TO EMKHAMBINI STOP AT MADUNDUBE, DROP OFF AND PICK UP AT RETURN TO
2.23	FROM STANGER		URN LEFT TO GLEDOW MILL ROAD, TURN RIGHT TO KING SHAKA ROAD PROCEED ALONG DROP OFF PASSENGERS AND RETURN TO STANGER TAXI RANK ON THE SAME ROUTE.
2.24	FROM STANGER STATION, TURN		URN LEFT TO CHIEF ALBERT LUTHULI STREET PROCEED PASSING STANGER POLICE JRN RIGHT ON COMPENSATION ROAD PROCEED TO DRIEFONTEIN TAXI RANK DROP AND ANK ON THE SAME ROUTE.
2.25	FROM STANGER ALONG R102 TU	RN LEFT SALT ROCK ROAD AND CROSSOV RS PASSING CBD TO BP GARAGE TO SHEF	EET TURN RIGHT TO GLEDOW MILL ROAD PROCEED AND TURN RIGHT TO JOIN R102 /ER N2 FREEWAY INTO SHEFIELD BEACH ROAD PROCEED SHEFIELD BEACH ROAD DROP FIELD BEACH DROP OFF AND PICK UP PASSENGERS AND RETURN TO STANGER TAXI RANK
2.26	FROM STANGER R74, PROCEED		IREET TURN LEFT INTO GLEDOW MILL ROUTE, RIGHT INTO KING SHAKA STREET LEFT INTO TO GREYTOWN TAXI RANK DROP OFF AND PICK UP PASSENGERS RETURN TO STANGER
2.27	FROM STANGER		T TURN LEFT INTO CHIEF ALBERT LUTHULI PROCEED PASSING STANGER POLICE STATION P DROP OFF AND PICK UP PASSENGER AND RETURN TO STANGER TAXI RANK ON THE
12.28	FROM STANGER R102 TURN RIGI		TURN LEFT INTO CHIEF ALBERT STREET PASSING STANGER POLICE STATION TURN INTO OOL TURN LEFT PROCEED TO SHOMBELA TOWNSHIP DROP OFF AND PICK UP PASSENGEF ITE.
2.29	FROM STANGER R102 TURN RIGI		TURN LEFT INTO CHIEF ALBERT STREET PASSING STANGER POLICE STATION TURN INTO KOBONGO TOWNSHIP DROP OFF AND PICK UP PASSENGER AND RETURN TO STQANGER
2.30	FROM STANGER R102 INTO SHAP		KOBONGO) I TURN LEFT INTO CHIEF ALBERT STREET PASSING STANGER POLICE STATION TURN INTO . ROAD PROCEED TO NKOBONGO TOWNSHIP DROP OFF AND PICK UP PASSENGER AND



	THE SAME ROUTE
12.33	KZNNRCBC601NS113479 - STANGER TO HLOMENDLINI.
	FROM STANGER TAXI RANK TURN LEFT INTO BALCOMB STREET TURN RIGHT INTO GLEDOW MILL ROAD, TURN LEFT INTO R102 PROCEED, TURN LEFT BDWOOD ROAD PASS BP GARAGE PROCEED HLOMENDLINI TOWNSHIP DROP OF AND PICK UP PASSENGERS AND RETURN TO STANGER TAXI RANK ON THE SAME ROUTE.

		transport		GAZETTE		
- 9		Department:		LGKZNG47-2023-FEB		
	Alternation State	Transport Province of KwaZulu-Natal		REGION: ALL		
1)	Application Nur	nber: APP0150931	2)	Gazette Number: LGKZNG47-2023-FEB		
3)	Applicant: NT N ID NO. 66040753 Association: N		4)	Applicant Address: PO BOX 2135 PORTSHEPSTONE		
5)	Existing Licenc ID NO. NOT APP	e Holder: NOT APPLICABLE PLICABLE	6)	4240 Existing Licence Holder Address: NOT APPLICABLE		
7)	Type of application	tion: NEW OPERATING LICENCE	8)	Operating Licence Number: NOTAVAILABLE		
9)	Vehicle Type: N	IINIBUS	10)	1 X 15 (SEATED) + 0 (STANDING)		
11)	Region: UGU-O	GWINI				
12.1	22067A22067A0	0054999 - NYANDEZULU TO PORT SHEPSTONE	1			
	NDUMENI FARM PROCEED TO P	I TURN OFF DIP TANK, WESELI, BHULUNGA, THAFENI ORT SHEPSTONE USING PARAGRAPH 01 DIRECT AND	KWAHLONGWA	TORE ROAD A442, MAPHUMULO, NKOMO, DLANGENI ESIKHALENI, A, BHEQU, BRIDGE, INSINGIZI SCHOOL D1055 BACK TO P55 NDEZULU P55 PROCEED TO PORT SHEPSTONE TURN RIGHT TO URN AROUND PROCEED AND JOIN P55 TO PORT SHEPSTONE TAXI		
12.2	22067A22067A0	0055002 - ESIGQONGWENI TO PORT SHEPSTONE				
	ESIGQOKWENI CRÈCHE, MACHI, TURN RIGHT INTO P55 INYANDEZULU KWANTAKA, BOMELA CHURCH, FAITH MISSION, KWATATA, NQOKO BOTTLE STORE, MDLUNGWANA, SANGWENI, RANK, BETINIA, SPORT GROUND, KLUSNER FARM SETTLEMENT STORE, TURN LEFT IZOTSHA ROBOTS, ZEST, APOSTOLIDEN, MEMEZI, NORWEGIAN CHURCH, KZT JOIN N2 MARBURG AND TURN RIGHT INTO MANDELA DRIVE, BATES, PORT SHEPSTONE TAXI RANK DIRECT AND RETURN.					
12.3	22067A2206EZ0	0055003 - ESIGQONGWENI TO MARGATE				
	BOTTLE STORE KWAFOSI, SOU <sup>T</sup> PARK DROP OF SANDS, TURN F	, MDLUNGWANA, SANGWENI RANK, BETINA SPORT GI TH COAST MALL, JOIN R620. SHELLY BEACH BUS STC F, FEDERATED TIMBERS, MANABA, LUCKY LOMATI, MI	ROUND, KLUSN P, UNION MOT IDAS, TURN LE	TAKA, BOMELA CHURCH, FAITH MISSION, KWATATA, NQOKO JER FARM SETTLEMENT STORE, GO THROUGH IZOTSHA ROBOTS, ORS, ST MITCHEL, UVONGO BUS STOP, DOUGLAS MITCHEL, BIRD FT AT ROBOT INTO MARINE DRIVE, MARGATE HOTEL, MARGATE SAPS, AND TURN LEFT INTO R620 TO MARGATE TAXI RANK		
12.4	2206EZ2206EZ0	0055001 - SANGWENI TO MARGATE				
	BOUNDARY TUP	RN AROUND TO P55 TOWARDS, MARGATE DIRECT AN		GUMBI, MTOLO PICK UP, NKOSI NDWALANE, IZOTSHA RIVER		
12.5	2206F42206EZ0	0055000 - NYANDEZULU TO MARGATE				
	TAXI RANK, BET	HANI SPORT GROUND, BUYANI, CROSS ROBOTS P55	, FOSI, SHELLY UGLAS MITCHE	LEMBE FLUSNERS FARM, STAND PIPE, MSIKABA A2410, SANGWENI BEACH BUS STOP, TURN RIGHT AND JOIN R620. PICK & PAY, EL BIRD PARK DROP OFF, FEDERATED TIMBERS, MANABA, LUCKYS		
12.6	2206LS22067A1	0054998 - GUGULETHU TO PORT SHEPSTONE				
	CHURCH, FAITH SETTLEMENT S	I CHURCH, KWATATA, NQOKO BOTTLE STORE, MDLUN TORE, TURN LEFT IZOTSHA ROBOTS, ZEST, APOSTOL	NGWANA, SANO DEN, MEMEZI, M	P55 NORTON FARM. NYANDEZULU RANK, KWANTAKA, BOMELA GWENI RANK, BETENIA, SPORT GROUND, FLUSNER FARM VORWEGIAN CHURCH, KZT, JOIN N2 MARBURG AND TURN RIGHT INTO PORT SHEPSTONE RANK DIRECT AND RETURN.		
	(THESE ARE PIC	CKING AND DROPPINGS).				
	ALTERNATIVE 1					
	MADLALA, MAN	SFIELD FARM, LAYNETTE ROAD, D178 MCHUNU STOR	E, MBUMBAZI,	PADDOCK ROAD, TURN LEFT AT PLANGWENI, MATHANGE, TURN OFF NORTON FARM, NYANDEZULU TAXI RANK, PROCEED TREET TO PORT SHEPSTONE TAXI RANK DIRECT AND RETURN.		
	ALTERNATIVE 2					
	GUGULETHU D916 OKHALWENI SPORT GROUNDS, COMMUNITY HALL ESIKHALENI, MZINDLE, KWA MAFU, NO1. THINGWANA BRIDGE, MADWALENI, MZINDLE, KWA MAFU, NO. 1 THINGWANA BRIDGE, MADWALENI, KWAMAFU NO.2, RAILWAY TRACKING TURN RIGHT P55 USING ROUTE STATE ON PARAGRAPH 02.					
	ALTERNATIVE 3					
	OF GOD, SANG OSLO BEACH 0	NENI, BUYANI, CROSS IZOTSHA ROBOTS P55, FOSI, T I, OLSO BEACH 02, DAWN VIEW, SHIP WRECK, HOSPIT	URN LEFT MYC FAL, CORNER S	255 NYANDEZULU, KWANTAKA, BOMELA, KWATATA, ASSEMBLIES JLA, DRIVE INN, MC DONALD FARM, NASH GARAGE, BOBOYI RIVER, STREET, MCARTHUR STREET REYNOLD STREET, DENNIS INTO RIDER STREET INTO PORT SHEPSTONE TAXI RANK DIRECT		

		transport		GAZETTE	
9		Department:		LGKZNG47-2023-FEB	
4		Transport <b>Province of KwaZulu-Natal</b>		REGION: ALL	
1)	Application Nur	nber: APP0150932	2)	Gazette Number: LGKZNG47-2023-FEB	
3)	Applicant: NT N ID NO. 66040753 Association: NY		4)	Applicant Address: PO BOX 2135 PORTSHEPSTONE	
5)	Existing Licence ID NO. NOT APP	e Holder: NOT APPLICABLE PLICABLE	6)	4240 Existing Licence Holder Address: NOT APPLICABLE	
7)	Type of applicat	tion: NEW OPERATING LICENCE	8)	Operating Licence Number: NOTAVAILABLE	
9)	Vehicle Type: M	IINIBUS	10)	1 X 15 (SEATED) + 0 (STANDING)	
11)	Region: UGU-O	GWINI			
12.1	22067A22067A0	0054999 - NYANDEZULU TO PORT SHEPSTONE			
	NDUMENI FARM PROCEED TO P	I TURN OFF DIP TANK, WESELI, BHULUNGA, THAFENI KWAH ORT SHEPSTONE USING PARAGRAPH 01 DIRECT AND RETU	LONGW/ JRN NYA	TORE ROAD A442, MAPHUMULO, NKOMO, DLANGENI ESIKHALENI, A, BHEQU, BRIDGE, INSINGIZI SCHOOL D1055 BACK TO P55 NDEZULU P55 PROCEED TO PORT SHEPSTONE TURN RIGHT TO 'URN AROUND PROCEED AND JOIN P55 TO PORT SHEPSTONE TAXI	
12.2	22067A22067A0	0055002 - ESIGQONGWENI TO PORT SHEPSTONE			
	STORE, MDLUN	GWANA, SANGWENI, RANK, BETINIA, SPORT GROUND, KLU MEMEZI, NORWEGIAN CHURCH, KZT JOIN N2 MARBURG AN	SNER FÁ	BOMELA CHURCH, FAITH MISSION, KWATATA, NQOKO BOTTLE RM SETTLEMENT STORE, TURN LEFT IZOTSHA ROBOTS, ZEST, RIGHT INTO MANDELA DRIVE, BATES, PORT SHEPSTONE TAXI	
12.3	22067A2206EZ0	0055003 - ESIGQONGWENI TO MARGATE			
	FROM ESIGQOKWENI CRÈCHE MACHU TURN RIGHT INTO P55 INYANDEZULU KWANTAKA, BOMELA CHURCH, FAITH MISSION, KWATATA, NQOKO BOTTLE STORE, MDLUNGWANA, SANGWENI RANK, BETINA SPORT GROUND, KLUSNER FARM SETTLEMENT STORE, GO THROUGH IZOTSHA ROBOTS, KWAFOSI, SOUTH COAST MALL, JOIN R620. SHELLY BEACH BUS STOP, UNION MOTORS, ST MITCHEL, UVONGO BUS STOP, DOUGLAS MITCHEL, BIRD PARK DROP OFF, FEDERATED TIMBERS, MANABA, LUCKY LOMATI, MIDAS, TURN LEFT AT ROBOT INTO MARINE DRIVE, MARGATE HOTEL, MARGATE SANDS, TURN RIGHT INTO UPLAND ROAD AND TURN RIGHT INTO ERASMUS ROAD, SAPS, AND TURN LEFT INTO R620 TO MARGATE TAXI RANK DIRECT AND RETURN USING THE SAME ROUTE.				
12.4	2206EZ2206EZ0	0055001 - SANGWENI TO MARGATE			
		NI TAXI RANK TURN LEFT TO ROAD D1014, MZOTHO PICK U RN AROUND TO P55 TOWARDS, MARGATE DIRECT AND RET		GUMBI, MTOLO PICK UP, NKOSI NDWALANE, IZOTSHA RIVER	
12.5	2206F42206EZ00	0055000 - NYANDEZULU TO MARGATE			
	TAXI RANK, BET	HANI SPORT GROUND, BUYANI, CROSS ROBOTS P55, FOSI	, SHELLY S MITCH	LEMBE FLUSNERS FARM, STAND PIPE, MSIKABA A2410, SANGWENI 7 BEACH BUS STOP, TURN RIGHT AND JOIN R620. PICK & PAY, EL BIRD PARK DROP OFF, FEDERATED TIMBERS, MANABA, LUCKYS	
12.6	2206LS22067A10	0054998 - GUGULETHU TO PORT SHEPSTONE			
	CHURCH, FAITH SETTLEMENT S	1. GUGULETHU D916, OKHALWENI, MADLALA, RAILWAY TRACKING, TURN RIGHT TO P55 NORTON FARM. NYANDEZULU RANK, KWANTAKA, BOMELA CHURCH, FAITH CHURCH, KWATATA, NQOKO BOTTLE STORE, MDLUNGWANA, SANGWENI RANK, BETENIA, SPORT GROUND, FLUSNER FARM SETTLEMENT STORE, TURN LEFT IZOTSHA ROBOTS, ZEST, APOSTODEN, MEMEZI, NORWEGIAN CHURCH, KZT, JOIN N2 MARBURG AND TURN RIGHT MANDELA DRIVE GATES, PORT NATAL, TAJ HOTEL, TURN LEFT ROBOTS AND RIGHT INTO PORT SHEPSTONE RANK DIRECT AND RETURN.			
	(THESE ARE PIC	CKING AND DROPPINGS).			
	ALTERNATIVE 1				
	MADLALA, MAN	SFIELD FARM, LAYNETTE ROAD, D178 MCHUNU STORE, MB	UMBAZI,	5 PADDOCK ROAD, TURN LEFT AT PLANGWENI, MATHANGE, TURN OFF NORTON FARM, NYANDEZULU TAXI RANK, PROCEED TREET TO PORT SHEPSTONE TAXI RANK DIRECT AND RETURN.	
	ALTERNATIVE 2	L			
	GUGULETHU D916 OKHALWENI SPORT GROUNDS, COMMUNITY HALL ESIKHALENI, MZINDLE, KWA MAFU, NO1. THINGWANA BRIDGE, MADWALENI, MZINDLE, KWA MAFU, NO. 1 THINGWANA BRIDGE, MADWALENI, KWAMAFU NO.2, RAILWAY TRACKING TURN RIGHT P55 USING ROUTE STATE ON PARAGRAPH 02.				
	ALTERNATIVE 3	L.			
	OF GOD, SANG OSLO BEACH 01	WENI, BUYANI, CROSS IZOTSHA ROBOTS P55, FOSI, TURN L I, OLSO BEACH 02, DAWN VIEW, SHIP WRECK, HOSPITAL, C	EFT MYC	P55 NYANDEZULU, KWANTAKA, BOMELA, KWATATA, ASSEMBLIES DLA, DRIVE INN, MC DONALD FARM, NASH GARAGE, BOBOYI RIVER, STREET, MCARTHUR STREET REYNOLD STREET, DENNIS INTO RIDER STREET INTO PORT SHEPSTONE TAXI RANK DIRECT	

		transport		GAZETTE	
2		Department:		LGKZNG47-2023-FEB	
4	ALL ALL ALL ALL ALL ALL ALL ALL ALL ALL	Transport <b>Province of KwaZulu-Natal</b>		REGION: ALL	
1)	Application Nu	<b>nber:</b> APP0150933	2)	Gazette Number: LGKZNG47-2023-FEB	
3)	Applicant: S NZ ID NO. 9702055 Association: N		4)	Applicant Address: P O BOX 2135 PORT SHEPSTONE 4240	
5)	Existing Licence ID NO. NOT API	e Holder: NOT APPLICABLE PLICABLE	6)	Existing Licence Holder Address: NOT APPLICABLE	
7)	Type of applica	tion: NEW OPERATING LICENCE	8)	Operating Licence Number: NOTAVAILABLE	
9)	Vehicle Type: N	IINIBUS	10)	1 X 15 (SEATED) + 0 (STANDING)	
11)	Region: UGU-O	GWINI			
12.1	22067A22067A0	0054999 - NYANDEZULU TO PORT SHEPSTONE			
	NYANDEZULU TAXI RANK, MBUTHWENI, SHABENI, THINGWANA RIVER, DAFELENI STORE ROAD A442, MAPHUMULO, NKOMO, DLANGENI ESIKHALENI, NDUMENI FARM TURN OFF DIP TANK, WESELI, BHULUNGA, THAFENI KWAHLONGWA, BHEQU, BRIDGE, INSINGIZI SCHOOL D1055 BACK TO P55 PROCEED TO PORT SHEPSTONE USING PARAGRAPH 01 DIRECT AND RETURN NYANDEZULU P55 PROCEED TO PORT SHEPSTONE TURN RIGHT TO KWAMAMTOLO STORE ROAD A2408, SHIBE TO MASELE, MBELE MKHIZE, MATOTO TURN AROUND PROCEED AND JOIN P55 TO PORT SHEPSTONE TAX RANK.				
12.2	22067A22067A0	0055002 - ESIGQONGWENI TO PORT SHEPSTONE			
	ESIGQOKWENI CRÈCHE, MACHI, TURN RIGHT INTO P55 INYANDEZULU KWANTAKA, BOMELA CHURCH, FAITH MISSION, KWATATA, NQOKO BOTTLE STORE, MDLUNGWANA, SANGWENI, RANK, BETINIA, SPORT GROUND, KLUSNER FARM SETTLEMENT STORE, TURN LEFT IZOTSHA ROBOTS, ZEST, APOSTOLIDEN, MEMEZI, NORWEGIAN CHURCH, KZT JOIN N2 MARBURG AND TURN RIGHT INTO MANDELA DRIVE, BATES, PORT SHEPSTONE TAXI RANK DIRECT AND RETURN.				
12.3	22067A2206EZ0	0055003 - ESIGQONGWENI TO MARGATE			
	FROM ESIGQOKWENI CRÈCHE MACHU TURN RIGHT INTO P55 INYANDEZULU KWANTAKA, BOMELA CHURCH, FAITH MISSION, KWATATA, NQOKO BOTTLE STORE, MDLUNGWANA, SANGWENI RANK, BETINA SPORT GROUND, KLUSNER FARM SETTLEMENT STORE, GO THROUGH IZOTSHA ROBOTS, KWAFOSI, SOUTH COAST MALL, JOIN R620. SHELLY BEACH BUS STOP, UNION MOTORS, ST MITCHEL, UVONGO BUS STOP, DOUGLAS MITCHEL, BIRD PARK DROP OFF, FEDERATED TIMBERS, MANABA, LUCKY LOMATI, MIDAS, TURN LEFT AT ROBOT INTO MARINE DRIVE, MARGATE HOTEL, MARGATE SANDS, TURN RIGHT INTO UPLAND ROAD AND TURN RIGHT INTO ERASMUS ROAD, SAPS, AND TURN LEFT INTO R620 TO MARGATE TAXI RANK DIRECT AND RETURN USING THE SAME ROUTE.				
12.4	2206EZ2206EZ0	0055001 - SANGWENI TO MARGATE			
		NI TAXI RANK TURN LEFT TO ROAD D1014, MZOTHO RN AROUND TO P55 TOWARDS, MARGATE DIRECT AI		GUMBI, MTOLO PICK UP, NKOSI NDWALANE, IZOTSHA RIVER	
12.5	2206F42206EZ0	0055000 - NYANDEZULU TO MARGATE			
	TAXI RANK, BET	THANI SPORT GROUND, BUYANI, CROSS ROBOTS P5	5, FOSI, SHELLY DUGLAS MITCHI	LEMBE FLUSNERS FARM, STAND PIPE, MSIKABA A2410, SANGWENI Y BEACH BUS STOP, TURN RIGHT AND JOIN R620. PICK & PAY, EL BIRD PARK DROP OFF, FEDERATED TIMBERS, MANABA, LUCKYS	
12.6	2206LS22067A1	0054998 - GUGULETHU TO PORT SHEPSTONE			
	CHURCH, FAITH SETTLEMENT S	1. GUGULETHU D916, OKHALWENI, MADLALA, RAILWAY TRACKING, TURN RIGHT TO P55 NORTON FARM. NYANDEZULU RANK, KWANTAKA, BOMELA CHURCH, FAITH CHURCH, KWATATA, NQOKO BOTTLE STORE, MDLUNGWANA, SANGWENI RANK, BETENIA, SPORT GROUND, FLUSNER FARM SETTLEMENT STORE, TURN LEFT IZOTSHA ROBOTS, ZEST, APOSTODEN, MEMEZI, NORWEGIAN CHURCH, KZT, JOIN N2 MARBURG AND TURN RIGHT MANDELA DRIVE GATES, PORT NATAL, TAJ HOTEL, TURN LEFT ROBOTS AND RIGHT INTO PORT SHEPSTONE RANK DIRECT AND RETURN.			
	(THESE ARE PIO	CKING AND DROPPINGS).			
	ALTERNATIVE 1	l.			
	MADLALA, MAN	SFIELD FARM, LAYNETTE ROAD, D178 MCHUNU STOI	RE, MBUMBAZI,	5 PADDOCK ROAD, TURN LEFT AT PLANGWENI, MATHANGE, TURN OFF NORTON FARM, NYANDEZULU TAXI RANK, PROCEED TREET TO PORT SHEPSTONE TAXI RANK DIRECT AND RETURN.	
	ALTERNATIVE 2	2.			
	MZINDLE, KWA	GUGULETHU D916 OKHALWENI SPORT GROUNDS, COMMUNITY HALL ESIKHALENI, MZINDLE, KWA MAFU, NO1. THINGWANA BRIDGE, MADWALENI, MZINDLE, KWA MAFU, NO. 1 THINGWANA BRIDGE, MADWALENI, KWAMAFU NO.2, RAILWAY TRACKING TURN RIGHT P55 USING ROUTE STATE ON PARAGRAPH 02.			
	ALTERNATIVE 3	3.			
	OF GOD, SANG OSLO BEACH 0	WENI, BUYANI, CROSS IZOTSHA ROBOTS P55, FOSI, 1, OLSO BEACH 02, DAWN VIEW, SHIP WRECK, HOSP	TURN LEFT MYC ITAL, CORNER S	P55 NYANDEZULU, KWANTAKA, BOMELA, KWATATA, ASSEMBLIES DLA, DRIVE INN, MC DONALD FARM, NASH GARAGE, BOBOYI RIVER, STREET, MCARTHUR STREET REYNOLD STREET, DENNIS INTO RIDER STREET INTO PORT SHEPSTONE TAXI RANK DIRECT	

		transport Department:		GAZETTE LGKZNG47-2023-FEB	
4		Transport <b>Province of KwaZulu-Natal</b>		REGION: ALL	
1)	Application Nur	nber: APP0150934	2)	Gazette Number: LGKZNG47-2023-FEB	
3)	Applicant: S NZ ID NO. 9702055 Association: NY		4)	Applicant Address: P O BOX 2135 PORT SHEPSTONE 4240	
5)	Existing Licenc ID NO. NOT APP	e Holder: NOT APPLICABLE PLICABLE	6)	Existing Licence Holder Address: NOT APPLICABLE	
7)	Type of application	tion: NEW OPERATING LICENCE	8)	Operating Licence Number: NOTAVAILABLE	
9)	Vehicle Type: N		10)	1 X 15 (SEATED) + 0 (STANDING)	
11)	Region: UGU-O				
12.1	22067A22067A00054999 - NYANDEZULU TO PORT SHEPSTONE NYANDEZULU TAXI RANK, MBUTHWENI, SHABENI, THINGWANA RIVER, DAFELENI STORE ROAD A442, MAPHUMULO, NKOMO, DLANGENI ESIKHALENI, NDUMENI FARM TURN OFF DIP TANK, WESELI, BHULUNGA, THAFENI KWAHLONGWA, BHEQU, BRIDGE, INSINGIZI SCHOOL D1055 BACK TO P55 PROCEED TO PORT SHEPSTONE USING PARAGRAPH 01 DIRECT AND RETURN NYANDEZULU P55 PROCEED TO PORT SHEPSTONE TURN RIGHT TO KWAMAMTOLO STORE ROAD A2408, SHIBE TO MASELE, MBELE MKHIZE, MATOTO TURN AROUND PROCEED AND JOIN P55 TO PORT SHEPSTONE TAXI RANK.				
12.2	22067A22067A00055002 - ESIGQONGWENI TO PORT SHEPSTONE ESIGQOKWENI CRÈCHE, MACHI, TURN RIGHT INTO P55 INYANDEZULU KWANTAKA, BOMELA CHURCH, FAITH MISSION, KWATATA, NQOKO BOTTLE STORE, MDLUNGWANA, SANGWENI, RANK, BETINIA, SPORT GROUND, KLUSNER FARM SETTLEMENT STORE, TURN LEFT IZOTSHA ROBOTS, ZEST, APOSTOLIDEN, MEMEZI, NORWEGIAN CHURCH, KZT JOIN N2 MARBURG AND TURN RIGHT INTO MANDELA DRIVE, BATES, PORT SHEPSTONE TAXI RANK DIRECT AND RETURN.				
12.3		0055003 - ESIGQONGWENI TO MARGATE			
	FROM ESIGQOKWENI CRÈCHE MACHU TURN RIGHT INTO P55 INYANDEZULU KWANTAKA, BOMELA CHURCH, FAITH MISSION, KWATATA, NQOKO BOTTLE STORE, MDLUNGWANA, SANGWENI RANK, BETINA SPORT GROUND, KLUSNER FARM SETTLEMENT STORE, GO THROUGH IZOTSHA ROBOTS, KWAFOSI, SOUTH COAST MALL, JOIN R620. SHELLY BEACH BUS STOP, UNION MOTORS, ST MITCHEL, UVONGO BUS STOP, DOUGLAS MITCHEL, BIRD PARK DROP OFF, FEDERATED TIMBERS, MANABA, LUCKY LOMATI, MIDAS, TURN LEFT AT ROBOT INTO MARINE DRIVE, MARGATE HOTEL, MARGATE SANDS, TURN RIGHT INTO UPLAND ROAD AND TURN RIGHT INTO ERASMUS ROAD, SAPS, AND TURN LEFT INTO R620 TO MARGATE TAXI RANK DIRECT AND RETURN USING THE SAME ROUTE.				
12.4	FROM SANGWE	0055001 - SANGWENI TO MARGATE NI TAXI RANK TURN LEFT TO ROAD D1014, MZOT RN AROUND TO P55 TOWARDS, MARGATE DIREC		GUMBI, MTOLO PICK UP, NKOSI NDWALANE, IZOTSHA RIVER	
12.5		0055000 - NYANDEZULU TO MARGATE	TAND HETOHN.		
	TAXI RANK, BET	HANI SPORT GROUND, BUYANI, CROSS ROBOTS	S P55, FOSI, SHELLY P, DOUGLAS MITCHI	LEMBE FLUSNERS FARM, STAND PIPE, MSIKABA A2410, SANGWENI ' BEACH BUS STOP, TURN RIGHT AND JOIN R620. PICK & PAY, EL BIRD PARK DROP OFF, FEDERATED TIMBERS, MANABA, LUCKYS	
12.6	2206LS22067A1	0054998 - GUGULETHU TO PORT SHEPSTONE			
	CHURCH, FAITH SETTLEMENT S	1. GUGULETHU D916, OKHALWENI, MADLALA, RAILWAY TRACKING, TURN RIGHT TO P55 NORTON FARM. NYANDEZULU RANK, KWANTAKA, BOMELA CHURCH, FAITH CHURCH, KWATATA, NQOKO BOTTLE STORE, MDLUNGWANA, SANGWENI RANK, BETENIA, SPORT GROUND, FLUSNER FARM SETTLEMENT STORE, TURN LEFT IZOTSHA ROBOTS, ZEST, APOSTODEN, MEMEZI, NORWEGIAN CHURCH, KZT, JOIN N2 MARBURG AND TURN RIGHT MANDELA DRIVE GATES, PORT NATAL, TAJ HOTEL, TURN LEFT ROBOTS AND RIGHT INTO PORT SHEPSTONE RANK DIRECT AND RETURN.			
	(THESE ARE PIC	CKING AND DROPPINGS).			
	ALTERNATIVE 1				
	MADLALA, MAN	SFIELD FARM, LAYNETTE ROAD, D178 MCHUNU	STORE, MBUMBAZI,	PADDOCK ROAD, TURN LEFT AT PLANGWENI, MATHANGE, TURN OFF NORTON FARM, NYANDEZULU TAXI RANK, PROCEED TREET TO PORT SHEPSTONE TAXI RANK DIRECT AND RETURN.	
	ALTERNATIVE 2				
	MZINDLE, KWA	GUGULETHU D916 OKHALWENI SPORT GROUNDS, COMMUNITY HALL ESIKHALENI, MZINDLE, KWA MAFU, NO1. THINGWANA BRIDGE, MADWALENI, MZINDLE, KWA MAFU, NO. 1 THINGWANA BRIDGE, MADWALENI, KWAMAFU NO.2, RAILWAY TRACKING TURN RIGHT P55 USING ROUTE STATE ON PARAGRAPH 02.			
	ALTERNATIVE 3	L.			
	OF GOD, SANG OSLO BEACH 0	WENI, BUYANI, CROSS IZOTSHA ROBOTS P55, FC I, OLSO BEACH 02, DAWN VIEW, SHIP WRECK, H0	OSI, TURN LEFT MYC OSPITAL, CORNER S	255 NYANDEZULU, KWANTAKA, BOMELA, KWATATA, ASSEMBLIES DLA, DRIVE INN, MC DONALD FARM, NASH GARAGE, BOBOYI RIVER, STREET, MCARTHUR STREET REYNOLD STREET, DENNIS INTO RIDER STREET INTO PORT SHEPSTONE TAXI RANK DIRECT	

		transport		GAZETTE	
2		Department:		LGKZNG47-2023-FEB	
4		Transport <b>Province of KwaZulu-Natal</b>		REGION: ALL	
1)	Application Nu	nber: APP0150937	2)	Gazette Number: LGKZNG47-2023-FEB	
3)	Applicant: S NZ ID NO. 9702055 Association: N		4)	Applicant Address: P O BOX 2135 PORT SHEPSTONE 4240	
5)	Existing Licence ID NO. NOT API	e Holder: NOT APPLICABLE PLICABLE	6)	Existing Licence Holder Address: NOT APPLICABLE	
7)	Type of applica	tion: NEW OPERATING LICENCE	8)	Operating Licence Number: NOTAVAILABLE	
9)	Vehicle Type: N	IINIBUS	10)	1 X 15 (SEATED) + 0 (STANDING)	
11)	Region: UGU-O	GWINI			
12.1	22067A22067A0	0054999 - NYANDEZULU TO PORT SHEPSTONE			
	NYANDEZULU TAXI RANK, MBUTHWENI, SHABENI, THINGWANA RIVER, DAFELENI STORE ROAD A442, MAPHUMULO, NKOMO, DLANGENI ESIKHALENI, NDUMENI FARM TURN OFF DIP TANK, WESELI, BHULUNGA, THAFENI KWAHLONGWA, BHEQU, BRIDGE, INSINGIZI SCHOOL D1055 BACK TO P55 PROCEED TO PORT SHEPSTONE USING PARAGRAPH 01 DIRECT AND RETURN NYANDEZULU P55 PROCEED TO PORT SHEPSTONE TURN RIGHT TO KWAMAMTOLO STORE ROAD A2408, SHIBE TO MASELE, MBELE MKHIZE, MATOTO TURN AROUND PROCEED AND JOIN P55 TO PORT SHEPSTONE TA RANK.				
12.2	22067A22067A0	0055002 - ESIGQONGWENI TO PORT SHEPSTONE			
	ESIGQOKWENI CRÈCHE, MACHI, TURN RIGHT INTO P55 INYANDEZULU KWANTAKA, BOMELA CHURCH, FAITH MISSION, KWATATA, NQOKO BOTTLE STORE, MDLUNGWANA, SANGWENI, RANK, BETINIA, SPORT GROUND, KLUSNER FARM SETTLEMENT STORE, TURN LEFT IZOTSHA ROBOTS, ZEST, APOSTOLIDEN, MEMEZI, NORWEGIAN CHURCH, KZT JOIN N2 MARBURG AND TURN RIGHT INTO MANDELA DRIVE, BATES, PORT SHEPSTONE TAXI RANK DIRECT AND RETURN.				
12.3	22067A2206EZ0	0055003 - ESIGQONGWENI TO MARGATE			
	FROM ESIGQOKWENI CRÈCHE MACHU TURN RIGHT INTO P55 INYANDEZULU KWANTAKA, BOMELA CHURCH, FAITH MISSION, KWATATA, NQOKO BOTTLE STORE, MDLUNGWANA, SANGWENI RANK, BETINA SPORT GROUND, KLUSNER FARM SETTLEMENT STORE, GO THROUGH IZOTSHA ROBOTS, KWAFOSI, SOUTH COAST MALL, JOIN R620. SHELLY BEACH BUS STOP, UNION MOTORS, ST MITCHEL, UVONGO BUS STOP, DOUGLAS MITCHEL, BIRD PARK DROP OFF, FEDERATED TIMBERS, MANABA, LUCKY LOMATI, MIDAS, TURN LEFT AT ROBOT INTO MARINE DRIVE, MARGATE HOTEL, MARGATE SANDS, TURN RIGHT INTO UPLAND ROAD AND TURN RIGHT INTO ERASMUS ROAD, SAPS, AND TURN LEFT INTO R620 TO MARGATE TAXI RANK DIRECT AND RETURN USING THE SAME ROUTE.				
12.4	2206EZ2206EZ0	0055001 - SANGWENI TO MARGATE			
		NI TAXI RANK TURN LEFT TO ROAD D1014, MZOTHO RN AROUND TO P55 TOWARDS, MARGATE DIRECT A		GUMBI, MTOLO PICK UP, NKOSI NDWALANE, IZOTSHA RIVER	
12.5	2206F42206EZ0	0055000 - NYANDEZULU TO MARGATE			
	TAXI RANK, BET	THANI SPORT GROUND, BUYANI, CROSS ROBOTS P5	5, FOSI, SHELLY OUGLAS MITCH	LEMBE FLUSNERS FARM, STAND PIPE, MSIKABA A2410, SANGWENI Y BEACH BUS STOP, TURN RIGHT AND JOIN R620. PICK & PAY, EL BIRD PARK DROP OFF, FEDERATED TIMBERS, MANABA, LUCKYS	
12.6	2206LS22067A1	0054998 - GUGULETHU TO PORT SHEPSTONE			
	CHURCH, FAITH SETTLEMENT S	I CHURCH, KWATATA, NQOKO BOTTLE STORE, MDLL TORE, TURN LEFT IZOTSHA ROBOTS, ZEST, APOSTO	JNGWANA, SAN DDEN, MEMEZI,	P55 NORTON FARM. NYANDEZULU RANK, KWANTAKA, BOMELA GWENI RANK, BETENIA, SPORT GROUND, FLUSNER FARM NORWEGIAN CHURCH, KZT, JOIN N2 MARBURG AND TURN RIGHT I INTO PORT SHEPSTONE RANK DIRECT AND RETURN.	
	(THESE ARE PIO	CKING AND DROPPINGS).			
	ALTERNATIVE 1				
	MADLALA, MAN	SFIELD FARM, LAYNETTE ROAD, D178 MCHUNU STO	RE, MBUMBAZI,	FADDOCK ROAD, TURN LEFT AT PLANGWENI, MATHANGE, TURN OFF NORTON FARM, NYANDEZULU TAXI RANK, PROCEED TREET TO PORT SHEPSTONE TAXI RANK DIRECT AND RETURN.	
	ALTERNATIVE 2	2.			
	MZINDLE, KWA	GUGULETHU D916 OKHALWENI SPORT GROUNDS, COMMUNITY HALL ESIKHALENI, MZINDLE, KWA MAFU, NO1. THINGWANA BRIDGE, MADWALENI, MZINDLE, KWA MAFU, NO. 1 THINGWANA BRIDGE, MADWALENI, KWAMAFU NO.2, RAILWAY TRACKING TURN RIGHT P55 USING ROUTE STATE ON PARAGRAPH 02.			
	ALTERNATIVE 3	3.			
	OF GOD, SANG OSLO BEACH 0	WENI, BUYANI, CROSS IZOTSHA ROBOTS P55, FOSI, 1, OLSO BEACH 02, DAWN VIEW, SHIP WRECK, HOSP	TURN LEFT MYC ITAL, CORNER S	P55 NYANDEZULU, KWANTAKA, BOMELA, KWATATA, ASSEMBLIES DLA, DRIVE INN, MC DONALD FARM, NASH GARAGE, BOBOYI RIVER, STREET, MCARTHUR STREET REYNOLD STREET, DENNIS INTO RIDER STREET INTO PORT SHEPSTONE TAXI RANK DIRECT	

		<b>transport</b> Department: Transport Province of KwaZulu-Natal		GAZETTE LGKZNG47-2023-FEB REGION: ALL
1)	Application Nun	nber: APP0150944	2)	Gazette Number: LGKZNG47-2023-FEB
3)	Applicant: SS SI ID NO. 90040454 Association: NC	18087	4)	Applicant Address: P.O BOX 1287 DUNDEE 3000
5)	Existing Licence ID NO. NOT APP	• Holder: NOT APPLICABLE LICABLE	6)	Existing Licence Holder Address: NOT APPLICABLE
7)	Type of applicat	ion: NEW OPERATING LICENCE	8)	Operating Licence Number: NOTAVAILABLE
9)	Vehicle Type: M	OTORCAR	10)	1 X 4 (SEATED) + 0 (STANDING)
11)	Region: UTHUK	ELA		
12.1	KZPRERC290306 AND RETURN.	6 - FROM 85 MCKENZIE STREET, DUNDEE TO DU	JNDEE TAXI RANK	TO ARRANGED PICKED UP POINTS WITHIN 50KM RADIUS DIRECT

		transport		CAZETTE		
25		transport       Department:		GAZETTE		
1		Transport		LGKZNG47-2023-FEB		
	Annual Calific	Province of KwaZulu-Natal		REGION: ALL		
1)	Application Num	nber: APP0150951	2)	Gazette Number: LGKZNG47-2023-FEB		
	Applicant: RP SI		4)	Applicant Address: TEHUIS BLOCK 13		
		DLOQOLO TAXI ASSOCIATION		ROOM 10		
				MANGOSUTHU HIGHWAY		
<b>E</b> )	Existing Lissner	Holder: NOT APPLICABLE	<b>C</b> )	4066 Existing Licence Holder Address:		
	ID NO. NOT APP		6)	NOT APPLICABLE		
7)	Type of applicat	ion: NEW OPERATING LICENCE	8)	Operating Licence Number: NOTAVAILABLE		
	Vehicle Type: M		10)	1 X 15 (SEATED) + 0 (STANDING)		
11) 12.1	Region: UGU-O					
12.1						
12.2		D TAXI RANK LOAD AND PROCEED WITH P197 AND PROCE 056323 - PORT SHEPSTONE TO QOLOQOLO		17/5 TO QUEUQUEU EUCATION.		
	FROM APPROVE	D TAXI RANK LOAD AND PROCEED WITH R102 PROCEED S	SPOFU R	DAD TO LELLAS DRIFT 5 TO QOLOQOLO LOCATION.		
12.3	2206LS22066V10	056333 - NOMOYI TO UMZINTO				
	FROM APPROVE	D TAXI RANK LOAD AND PROCEED WITH D955 TO LELLOS	DRIFT 5	PROCEED WITH D955 TO HELLOS TO UMZINTO TAXI RANK.		
12.4	2206LS2206LS00	056318 - EMADUNGENI TO DURBAN.				
				TH ROAD P75 PICK UP PROCEED WITH ROAD P197 VIA UMZINTO OTBURGH DROP OFF ONLY PROCEED WITH N2 FREEWAY VIA		
	ISIPINGO THROU	JGH JOYNER ROAD PROCEED WITH M35 DROP OFF ONLY	PROCEE	D WITH M35 DROP OFF ONLY PROCEED WITH PROSPECTON ROAD RBAN RANK DROP OFF AND LOAD BACK TO EMADUNGENI.		
12.5		056320 - DURBAN TO QOLOQOLO.				
		TAXI RANK LOAD AND PROCEED WITH M4 PROCEED WITH	H N2 SOL	ITH AND PROCEED WITH P197 TO P75 AND QOLOQOLO GET TO		
12.6	LOCATION. 2206L S2206L S00	056322 - TURTON TO QOLOQOLO.				
		ED TAXI RANK LOAD AND PROCEED TO SPOFU ROAD PROC	CEED WIT	TH LELLOS DRIFT 5 TO QOLOQOLO LOCATION		
12.7		056324 - DURBAN TO NOMOYI				
			D WITH N	M4 PROCEED N2 SOUTH AND PROCEED WITH P197 TO P75 AND		
12.8		LELLOS DRIFT 5 TO D955 TO NOMOYI LOCATION. 056325 - DURBAN TO EMADUNGENI				
			TH N2 SC	OUTH PROCEED WITH P197 TO P75 PROCEED WITH UMGAI ROAD		
	TO MADUNGENI	ROAD TO MADUNGENI AREA.				
12.9		1056328 - DADENI TO DURBAN				
	FROM APPROVE DURBAN TO WA		ELLOS D	RIFT TO P75 PROCEED WITH N2 NORTH PROCEED WITH M4		
12.10	2206LS2206LS00	056329 - HYMAN TO TURTON				
10.11		D TAXI LOAD PROCEED WITH LELLOS DRIFT 5 PROCEEWE	WITH SI	POFU ROAD TO TURTON LOCATION.		
12.11						
12.12		ED TAXI RANK LOAD PROCEED WITH LELLOS DRIFT 5 TO SI 1056331 - LELLOS DRIFT TO DURBAN	POFU RO	AD PROCEED TO TURTON LOCATION.		
			ED WITH	D955 BHOBHWENI LOATION PROCEED TO R102 PROCEED WITH		
	N2 FREEWAY PF	ROCEED WITH M4 TO WARWICK TAXI RANK.				
12.13						
12.14		D TAXI RANK LOAD AND PROCEED WITH MADUNGENI ROA )056326 - QOLOQOLO TO SCOTTBURGH	AD PROC	EED WITH P75 TO P197 PROCEED TO UMHOHA TAXI RANK.		
	FROM APPROVE	D TAXI RANK LOAD PROCEED WITH P75 PICK UP PROCEE	D WITH F	197VIA UMZINTO PROCEED WITH P22 TO P23 TO SCOTTBURGH		
12.15		0056327 - SCOTTBURGH TO QOLOQOLO				
	FROM APPROVE	D TAXI TRANK LOAD PROCEED WITH P23 TO P22 PROCEE	D WITH F	197 TO P75 TO QOLOQOLO LOACTION.		
12.16	2209WC22066V1	0055990 - QOLOQOLO TO UMZINTO.				
40.17	+	O TAXI RANK PICK UP AND PROCEED WITH ROAD P75 JOI	NING UM	ZINTO TAXI RANK DIRECT AND RETURN.		
12.17						
		FROM QOLOQOLO PROCEED WITH P75 PICK AND PROCEED WITH LELLOS DRIFT 5 PICK UP AND PROCEED WITH SPOFU ROAD PICK UP AND PROCEED WITH R102 DIRECT TO PORT SHEPSTONE RANK AND LOAD BACK TO QOLOQOLO.				

#### CONTINUES ON PAGE 130 OF BOOK 2

Printed by and obtainable from the Government Printer, Bosman Street, Private Bag X85, Pretoria, 0001. Contact Centre Tel: 012-748 6200. eMail: info.egazette@gpw.gov.za Publications: Tel: (012) 748 6053, 748 6061, 748 6065

This gazette is also available free online at www.gpwonline.co.za



KwaZulu-Natal Province KwaZulu-Natal Provinsie

Isifundazwe saKwaZulu-Natali

### Provincial Gazette • Provinsiale Koerant • Igazethi Yesifundazwe


(Registered at the post office as a newspaper) • (As 'n nuusblad by die poskantoor geregistreer) (Irejistiwee njengephephandaba eposihhovisi)

Vol: 17

PIETERMARITZBURG 23 MARCH 2023 23 MAART 2023

No: 2523

PART 2 OF 3



a



Department: Transport **Province of KwaZulu-Natal** 

#### GAZETTE LGKZNG47-2023-FEB

**REGION: ALL** 

FROM QOLOQOLO TAXI RANK PICK UP AND PROCEED WITH P197 ROAD, FROM P19 TO N2 FREEWAY PROCEEDING TO DURBAN JOYNER ROAD DROP OFF ONLY PROCEED TO M35 ROAD DROP OFF ONLY PROCEED WITH PROSPECTON ROAD JOINING OLD MAIN ROAD ISIPINGO JOINING M35 DROP OFF ONLY PROCEED TO R102 DROP OFF ONLY PROCEED WITH HIMALAYA ROAD DROP OFF ONLY PROCEED TO M4 FREEWAY TO DURBAN RANK IN WARWICK AVENUE AND RETURN USING M4 FREEWAY BACK TO N2 DIRECT AND RETURN TO KWA QOLOQOLO.
2209WC2206LS00055995 - NOMOYI TO DURBAN
FROM NOMOYI /SNAGQU PICK UP AND PROCEED WITH D955 ROAD PICK UP PROCEED WITH LELLOS DRIFT 5 PICK UP A PROCEED WITH ROAD P75 PICK UP AND PROCEED WITH ROAD P197 INTO UMZINTO TAXI RANK, DROP OFF ONLY WITH ROAD P22 JOIN P23 ROAD INTO SCOTTBURGH TAXI RANK DROP OFF ONLY PROCEED WITH N2 FREEWAY INTO ISIPINGO DROP OFF ONLY, PROCEED WITH JOYNER ROADE DROP OFF ONLY PROCEED WITH M35 DROP OFF ONLY, CROSS PROSPECTON ROAD WITH RANA ROAD DROP OFF ONLY PROCEED WITH M35 DROP OFF ONLY CROSS PROSPECTON ROAD WITH RANA ROAD DROP OFF ONLY PROCEED.
2209WC2209WC00055992 - QOLOQOLO TO TURTON
FROM QOLOQOLO PROCEED WITH P75 PICK UP AND PROCEED WITH LELLOS DRIFT 5 PICK UP PROCEED WITH SPOFU ROAD PICK UP AND PROCEED TO TURTON RANK AND LOAD BACK TO QOLOQOLO.

		<b>transport</b> Department: Transport		GAZETTE LGKZNG47-2023-FEB REGION: ALL	
	ALL ALL ALL ALL ALL ALL ALL ALL ALL ALL	Province of KwaZulu-Natal		REGION: ALL	
1)		nber: APP0150952	2)	Gazette Number: LGKZNG47-2023-FEB	
3)	Applicant: SP N ID NO. 76032356 Association: NY		4)	Applicant Address: PO BOX 1272 PORT SHEPSTONE 4240	
5)	Existing Licence ID NO. NOT APF	e Holder: NOT APPLICABLE PLICABLE	6)	Existing Licence Holder Address: NOT APPLICABLE	
7)	Type of applicat	tion: NEW OPERATING LICENCE	8)	Operating Licence Number: NOTAVAILABLE	
9)	Vehicle Type: M	INIBUS	10)	1 X 15 (SEATED) + 0 (STANDING)	
11)	Region: UGU-O	GWINI			
12.1	22067A22067A00	0054999 - NYANDEZULU TO PORT SHEPSTONE			
	NDUMENI FARM PROCEED TO P	TURN OFF DIP TANK, WESELI, BHULUNGA, THAFEI ORT SHEPSTONE USING PARAGRAPH 01 DIRECT A	NI KWAHLONGW/ ND RETURN NYA	TORE ROAD A442, MAPHUMULO, NKOMO, DLANGENI ESIKHALENI, A, BHEQU, BRIDGE, INSINGIZI SCHOOL D1055 BACK TO P55 NDEZULU P55 PROCEED TO PORT SHEPSTONE TURN RIGHT TO URN AROUND PROCEED AND JOIN P55 TO PORT SHEPSTONE TAXI	
12.2	22067A22067A00	0055002 - ESIGQONGWENI TO PORT SHEPSTONE			
	ESIGQOKWENI CRÈCHE, MACHI, TURN RIGHT INTO P55 INYANDEZULU KWANTAKA, BOMELA CHURCH, FAITH MISSION, KWATATA, NQOKO BOTTLE STORE, MDLUNGWANA, SANGWENI, RANK, BETINIA, SPORT GROUND, KLUSNER FARM SETTLEMENT STORE, TURN LEFT IZOTSHA ROBOTS, ZEST, APOSTOLIDEN, MEMEZI, NORWEGIAN CHURCH, KZT JOIN N2 MARBURG AND TURN RIGHT INTO MANDELA DRIVE, BATES, PORT SHEPSTONE TAXI RANK DIRECT AND RETURN.				
12.3	22067A2206EZ00	0055003 - ESIGQONGWENI TO MARGATE			
	FROM ESIGQOKWENI CRÈCHE MACHU TURN RIGHT INTO P55 INYANDEZULU KWANTAKA, BOMELA CHURCH, FAITH MISSION, KWATATA, NQOKO BOTTLE STORE, MDLUNGWANA, SANGWENI RANK, BETINA SPORT GROUND, KLUSNER FARM SETTLEMENT STORE, GO THROUGH IZOTSHA ROBOTS, KWAFOSI, SOUTH COAST MALL, JOIN R620. SHELLY BEACH BUS STOP, UNION MOTORS, ST MITCHEL, UVONGO BUS STOP, DOUGLAS MITCHEL, BIRD PARK DROP OFF, FEDERATED TIMBERS, MANABA, LUCKY LOMATI, MIDAS, TURN LEFT AT ROBOT INTO MARINE DRIVE, MARGATE HOTEL, MARGATE SANDS, TURN RIGHT INTO UPLAND ROAD AND TURN RIGHT INTO ERASMUS ROAD, SAPS, AND TURN LEFT INTO R620 TO MARGATE TAXI RANK DIRECT AND RETURN USING THE SAME ROUTE.				
12.4	2206EZ2206EZ0	0055001 - SANGWENI TO MARGATE			
		NI TAXI RANK TURN LEFT TO ROAD D1014, MZOTHO NA AROUND TO P55 TOWARDS, MARGATE DIRECT A		GUMBI, MTOLO PICK UP, NKOSI NDWALANE, IZOTSHA RIVER	
12.5	2206F42206EZ00	0055000 - NYANDEZULU TO MARGATE			
	TAXI RANK, BET UNION MOTORS	FROM OHLANGENI (BOUNDARIES), EZIMANGWENI, MAVUNDLA SCHOOL TURN SHELEMBE FLUSNERS FARM, STAND PIPE, MSIKABA A2410, SANGWENI TAXI RANK, BETHANI SPORT GROUND, BUYANI, CROSS ROBOTS P55, FOSI, SHELLY BEACH BUS STOP, TURN RIGHT AND JOIN R620. PICK & PAY, UNION MOTORS, ST MIKES DROP OFF R620, UVONGO BUS STOP, DOUGLAS MITCHEL BIRD PARK DROP OFF, FEDERATED TIMBERS, MANABA, LUCKYS LOMAN, MIDAS, INTO MARINE DRIVE, ROAD, INTO R620, TO MARGATE TAXI.			
12.6	2206LS22067A10	0054998 - GUGULETHU TO PORT SHEPSTONE			
	CHURCH, FAITH SETTLEMENT S	1. GUGULETHU D916, OKHALWENI, MADLALA, RAILWAY TRACKING, TURN RIGHT TO P55 NORTON FARM. NYANDEZULU RANK, KWANTAKA, BOMELA CHURCH, FAITH CHURCH, KWATATA, NQOKO BOTTLE STORE, MDLUNGWANA, SANGWENI RANK, BETENIA, SPORT GROUND, FLUSNER FARM SETTLEMENT STORE, TURN LEFT IZOTSHA ROBOTS, ZEST, APOSTODEN, MEMEZI, NORWEGIAN CHURCH, KZT, JOIN N2 MARBURG AND TURN RIGHT MANDELA DRIVE GATES, PORT NATAL, TAJ HOTEL, TURN LEFT ROBOTS AND RIGHT INTO PORT SHEPSTONE RANK DIRECT AND RETURN.			
	(THESE ARE PIC	KING AND DROPPINGS).			
	ALTERNATIVE 1				
	MADLALA, MANS	SFIELD FARM, LAYNETTE ROAD, D178 MCHUNU STO	DRE, MBUMBAZI,	PADDOCK ROAD, TURN LEFT AT PLANGWENI, MATHANGE, TURN OFF NORTON FARM, NYANDEZULU TAXI RANK, PROCEED TREET TO PORT SHEPSTONE TAXI RANK DIRECT AND RETURN.	
	ALTERNATIVE 2				
	GUGULETHU D916 OKHALWENI SPORT GROUNDS, COMMUNITY HALL ESIKHALENI, MZINDLE, KWA MAFU, NO1. THINGWANA BRIDGE, MADWALENI, MZINDLE, KWA MAFU, NO. 1 THINGWANA BRIDGE, MADWALENI, KWAMAFU NO.2, RAILWAY TRACKING TURN RIGHT P55 USING ROUTE STATE ON PARAGRAPH 02.				
	ALTERNATIVE 3				
	OF GOD, SANGW OSLO BEACH 01	GUGULETHU D916 OKHALWENI, MADLALA, NSANGWINI, MADLALA TURN RIGHT TO P55 NYANDEZULU, KWANTAKA, BOMELA, KWATATA, ASSEMBLIES OF GOD, SANGWENI, BUYANI, CROSS IZOTSHA ROBOTS P55, FOSI, TURN LEFT MYOLA, DRIVE INN, MC DONALD FARM, NASH GARAGE, BOBOYI RIVER, OSLO BEACH 01, OLSO BEACH 02, DAWN VIEW, SHIP WRECK, HOSPITAL, CORNER STREET, MCARTHUR STREET REYNOLD STREET, DENNIS SHEPSTONE STREET, QUARRY ROAD CROSS ROBOT AT NELSON MANDELA DRIVE INTO RIDER STREET INTO PORT SHEPSTONE TAXI RANK DIRECT			

5		transport		GAZETTE		
Z		Transport Province of KwaZulu-Natal		REGION: ALL		
1)	Application Nur	nber: APP0150953	2)	Gazette Number: LGKZNG47-2023-FEB		
3)	Applicant: SP N ID NO. 76032350 Association: N		4)	Applicant Address: PO BOX 1272 PORT SHEPSTONE 4240		
5)	Existing Licenc ID NO. NOT APP	e Holder: NOT APPLICABLE PLICABLE	6)	Existing Licence Holder Address: NOT APPLICABLE		
7)	Type of applica	tion: NEW OPERATING LICENCE	8)	Operating Licence Number: NOTAVAILABLE		
9)	Vehicle Type: N		10)	1 X 15 (SEATED) + 0 (STANDING)		
11)	Region: UGU-O					
12.1	22067A22067A00054999 - NYANDEZULU TO PORT SHEPSTONE NYANDEZULU TAXI RANK, MBUTHWENI, SHABENI, THINGWANA RIVER, DAFELENI STORE ROAD A442, MAPHUMULO, NKOMO, DLANGENI ESIKHALENI, NDUMENI FARM TURN OFF DIP TANK, WESELI, BHULUNGA, THAFENI KWAHLONGWA, BHEQU, BRIDGE, INSINGIZI SCHOOL D1055 BACK TO P55 PROCEED TO PORT SHEPSTONE USING PARAGRAPH 01 DIRECT AND RETURN NYANDEZULU P55 PROCEED TO PORT SHEPSTONE TURN RIGHT TO KWAMAMTOLO STORE ROAD A2408, SHIBE TO MASELE, MBELE MKHIZE, MATOTO TURN AROUND PROCEED AND JOIN P55 TO PORT SHEPSTONE TAXI RANK.					
12.2	22067A22067A00055002 - ESIGQONGWENI TO PORT SHEPSTONE ESIGQOKWENI CRÈCHE, MACHI, TURN RIGHT INTO P55 INYANDEZULU KWANTAKA, BOMELA CHURCH, FAITH MISSION, KWATATA, NQOKO BOTTLE STORE, MDLUNGWANA, SANGWENI, RANK, BETINIA, SPORT GROUND, KLUSNER FARM SETTLEMENT STORE, TURN LEFT IZOTSHA ROBOTS, ZEST, APOSTOLIDEN, MEMEZI, NORWEGIAN CHURCH, KZT JOIN N2 MARBURG AND TURN RIGHT INTO MANDELA DRIVE, BATES, PORT SHEPSTONE TAXI RANK DIRECT AND RETURN.					
12.3	22067A2206EZ0	0055003 - ESIGQONGWENI TO MARGATE				
	FROM ESIGQOKWENI CRÈCHE MACHU TURN RIGHT INTO P55 INYANDEZULU KWANTAKA, BOMELA CHURCH, FAITH MISSION, KWATATA, NQOKO BOTTLE STORE, MDLUNGWANA, SANGWENI RANK, BETINA SPORT GROUND, KLUSNER FARM SETTLEMENT STORE, GO THROUGH IZOTSHA ROBOTS, KWAFOSI, SOUTH COAST MALL, JOIN R620. SHELLY BEACH BUS STOP, UNION MOTORS, ST MITCHEL, UVONGO BUS STOP, DOUGLAS MITCHEL, BIRD PARK DROP OFF, FEDERATED TIMBERS, MANABA, LUCKY LOMATI, MIDAS, TURN LEFT AT ROBOT INTO MARINE DRIVE, MARGATE HOTEL, MARGATE SANDS, TURN RIGHT INTO UPLAND ROAD AND TURN RIGHT INTO ERASMUS ROAD, SAPS, AND TURN LEFT INTO R620 TO MARGATE TAXI RANK DIRECT AND RETURN USING THE SAME ROUTE.					
12.4	FROM SANGWE			GUMBI, MTOLO PICK UP, NKOSI NDWALANE, IZOTSHA RIVER		
12.5		RN AROUND TO P55 TOWARDS, MARGATE DIREC	STAND RETURN.			
	FROM OHLANG TAXI RANK, BET UNION MOTORS	2206F42206EZ00055000 - NYANDEZULU TO MARGATE FROM OHLANGENI (BOUNDARIES), EZIMANGWENI, MAVUNDLA SCHOOL TURN SHELEMBE FLUSNERS FARM, STAND PIPE, MSIKABA A2410, SANGWENI TAXI RANK, BETHANI SPORT GROUND, BUYANI, CROSS ROBOTS P55, FOSI, SHELLY BEACH BUS STOP, TURN RIGHT AND JOIN R620. PICK & PAY, UNION MOTORS, ST MIKES DROP OFF R620, UVONGO BUS STOP, DOUGLAS MITCHEL BIRD PARK DROP OFF, FEDERATED TIMBERS, MANABA, LUCKYS LOMAN, MIDAS, INTO MARINE DRIVE, ROAD, INTO R620, TO MARGATE TAXI.				
12.6	2206LS22067A1	0054998 - GUGULETHU TO PORT SHEPSTONE				
	CHURCH, FAITH SETTLEMENT S	I CHURCH, KWATATA, NQOKO BOTTLE STORE, M TORE, TURN LEFT IZOTSHA ROBOTS, ZEST, APO	MDLUNGWANA, SAN DSTODEN, MEMEZI, I	I P55 NORTON FARM. NYANDEZULU RANK, KWANTAKA, BOMELA GWENI RANK, BETENIA, SPORT GROUND, FLUSNER FARM NORWEGIAN CHURCH, KZT, JOIN N2 MARBURG AND TURN RIGHT I INTO PORT SHEPSTONE RANK DIRECT AND RETURN.		
	(THESE ARE PIC	CKING AND DROPPINGS).				
	ALTERNATIVE 1					
	MADLALA, MAN	SFIELD FARM, LAYNETTE ROAD, D178 MCHUNU	STORE, MBUMBAZI,	5 PADDOCK ROAD, TURN LEFT AT PLANGWENI, MATHANGE, TURN OFF NORTON FARM, NYANDEZULU TAXI RANK, PROCEED TREET TO PORT SHEPSTONE TAXI RANK DIRECT AND RETURN.		
	ALTERNATIVE 2					
	MZINDLE, KWA	GUGULETHU D916 OKHALWENI SPORT GROUNDS, COMMUNITY HALL ESIKHALENI, MZINDLE, KWA MAFU, NO1. THINGWANA BRIDGE, MADWALENI, MZINDLE, KWA MAFU, NO. 1 THINGWANA BRIDGE, MADWALENI, KWAMAFU NO.2, RAILWAY TRACKING TURN RIGHT P55 USING ROUTE STATE ON PARAGRAPH 02.				
	ALTERNATIVE 3	L				
	OF GOD, SANG OSLO BEACH 0	WENI, BUYANI, CROSS IZOTSHA ROBOTS P55, F0 I, OLSO BEACH 02, DAWN VIEW, SHIP WRECK, H	OSI, TURN LEFT MYC IOSPITAL, CORNER S	255 NYANDEZULU, KWANTAKA, BOMELA, KWATATA, ASSEMBLIES DLA, DRIVE INN, MC DONALD FARM, NASH GARAGE, BOBOYI RIVER, STREET, MCARTHUR STREET REYNOLD STREET, DENNIS INTO RIDER STREET INTO PORT SHEPSTONE TAXI RANK DIRECT		

		<b>transport</b> Department: Transport Province of KwaZulu-Natal		GAZETTE LGKZNG47-2023-FEB REGION: ALL	
1)	Application Nur	nber: APP0150955	2)	Gazette Number: LGKZNG47-2023-FEB	
3)	Applicant: SP N ID NO. 7603235 Association: ZA		4)	Applicant Address: PO BOX 1272 PORT SHEPSTONE 4240	
5)	Existing Licenc ID NO. NOT APP	e Holder: NOT APPLICABLE PLICABLE	6)	Existing Licence Holder Address: NOT APPLICABLE	
7)	Type of applica	tion: NEW OPERATING LICENCE	8)	Operating Licence Number: NOTAVAILABLE	
9)	Vehicle Type: N	IINIBUS	10)	1 X 15 (SEATED) + 0 (STANDING)	
11)	Region: UGU-O	GWINI			
12.1	2100HE11008Z1	0054980 - 4. PORT SHEPSTONE TO JOHANNESBURG.			
	PORT SHEPSTONE TAXI RANK TO RYDER STREET JOINING R102 TO HIBBERDENE TURN WINKELSPRUIT TO UMBUMBULU TO PIETERMARITZBURG TO N3 WEST JOHANNESBURG, INTO AND ALONG HARROW ROAD, ANDERSON STREET TO WANDERERS STREET TAXI RANK JOHANNESBURG AND RETURN.				
12.2	2100HE21004R1	0054976 - PORT SHEPSTONE TO DURBAN			
	PORT SHEPSTONE ALONG RYDER STREET JOINING R102 TO HIBBERDENE LOAD HIBBERDENE, FAFA, UMKOMAAS, AMANZIMTOTI JOINING JOURNEY ROAD TO OFF LOAD ISIPHINGO, REUNION, WEMA TO BROOK STREET 61, AND RETURN TO PORT SHEPSTONE OFFLOAD, UMTHWALUME, HIBBERDENE TO PORT SHEPSTONE TAXI RANK RYDER STREET.				
12.3	2100HE3202US1	0054979 - PORT SHEPSTONE TO MTATA			
	PORT SHEPSTONE TAXI RANK TO MANDELA DRIVE ALONG N2 IZINGOLWENI- HARDING- KOKSTAD OFF LOAD MT AYLIFF, QUMBU, TSOLO, MT FREE TO UMTATA TO MADERIA STREET, AND RETURN TO PORT SHEPSTONE. OFF LOAD PADDOCK, MURCHISON, BOBOYI, MARBURG BATES DIRECT TO PORT SHEPSTONE TAXI RANK.				
12.4	22067A22066O1	0054977 - 2. PORT SHEPSTONE TO UMZINTO			
	PORT SHEPSTONE TAXI RANK ALONG RYDER STREET JOINING R102 TO HIBBERDEN JOINING SEZELA ROAD TO UMZINTO TAXI RANK RETURN TO PORT SHEPSTONE TAXI RANK OFF LOAD FAFA, HIBBERDENE DIRECT TO PORT SHEPSTONE TAXI RANK.				
12.5	K2NPR32000882	OL98009 - PORT SHEPSTONE TO KOKSTAD.			
	FORWARD ROU	TE.			
	NO PICK UP ON			TINTO NELSON MANDELA DRIVE PROCEED, TURN RIGHT INTO N2 IAIN ROAD RIGHT INTO HOPE STREET PROCEED TURN RIGHT INTO	
	RETURN ROUTE	Ξ.			
	PROCEED PASS	ED TAXI RANK KOKSTAD LEFT INTO HOPE STREET LEFT INT 3 MURCHISON, BHOBHOYI, MARBURG TURN LEFT INTO NEL: 31 RANK PORT SHEPSTONE AND OFFLOAD PASSENGERS.		ROAD JOIN R56, NO PICK UP ON THE ROAD TURN LEFT INTO N2, NDELA DRIVE TURN LEFT INTO RYDER STREET AND INTO	
12.6	K2NPR32000882	20L98017 - PORT SHEPSTONE TO BIZANA.			
	FORWARD ROU	TE.			
	QUALITY STREE PASSENGERS (	ET AND RIGHT INTO OSCAR NERO STREET, TURN LEFT INTO	N2 PRC	TINTO NELSON MANDELA DRIVE PROCEED TURN LEFT INTO ICEED AND TURN RIGHT INTO R61 NO PICKING UP OF ELEPELE PROCEED ALONG R61 AND LEFT INTO APPROVED TAXI	
	RETURN ROUTE	Ξ.			
	TAXI RANK TUR		STREET	KING UP PASSENGERS BEFORE REACHING PORT SHEPSTONE AND TURN LEFT INTO QUALITY STREET, PROCEED TURN RIGHT PROVED TAXI RANK PORT SHEPSTONE AND OFF LOAD.	
12.7	K2NPR32000882	20L98049 - PORT SHEPSTONE TO LUSIKISIKI.			
	FORWARD ROU	TE.			
	QUALITY STREE		TURN LI	HT INTO NELSON MANDELA DRIVE, PROCEED TURN LEFT INTO EFT N2, PROCEED ALONG R61 NO PICK UP ON THE ROAD, PASS AT AGWAMBU, PHAMATHOU, THANDATHO, SAINT ELIZABETH	
	RETURN ROUTE	Ξ.			
	PROCEED AND LEFT INTO R620 N2 PROCEED ,	PASS AT REDOUBT, LUKHOLO, PELEPELE, SEA VIEW, PORT ), PASS MARGATE PASS SHELLY BEACH TURN LEFT INTO R'	EDWAF 103 IZOT QUALITY	ROAD, PROCEED ALONG R61 NO PICK UP AT FLAGSTAFF, BIZANA D, TONGASI, SOUTH BROOM TURN RIGHT INTO ALFODAVE TURN SHA ROAD TURN RIGHT INTO R61 PROCEED AND TURN LEFT INTO STREET TURN RIGHT INTO NELSON MANDELA DRIVE, PROCEED NE AND OFF LOAD.	



### transport

Department: Transport **Province of KwaZulu-Natal** 

#### GAZETTE LGKZNG47-2023-FEB

**REGION: ALL** 

#### 12.8 K2NPR32000882OL98065 - PORT SHEPSTONE TO UMZIMKHULU.

FORWARD ROUTE.

FROM APPROVED TAXI RANK PORT SHEPSTONE INTO RYDER STREET TURN RIGHT INTO NELSON MANDELA DRIVE PROCEED TURN RIGHT INTO N2 AND PROCEED ALONG NO PICKING UP PASSENGERS, TURN RIGHT INTO R56 PROCEED AND PASS AT MBIZWENI HOSPITAL, PASS AT RIETVLEI PROCEED TO APPROVED TAXI RANK UMZIMKHULU AND OFF LOAD PASSENGERS.

RETURN ROUTE.

FROM APPROVED TAXI RANK UMZIMKHULU TURN INTO R56 PROCEED ALONG R56 TURN LEFT INTO N2 PROCEED PASS HARDING PROCEED PASS AT IZINGOLWENI, MURCHISON, BHOBHOYI, MARBURG, PROCEED AND TURN LEFT INTO NELSON MANDELA DRIVE TURN LEFT INTO RYDER STREET AND INTO APPROVED TAXI RANK PORT SHEPSTONE NO PICKING UP OF PASSENGERS ON THE ROUTE TO PORT SHEPSTONE.

		<b>transport</b> Department: Transport Province of KwaZulu-Natal		GAZETTE LGKZNG47-2023-FEB REGION: ALL
1)	Application Nun	nber: APP0150960	2)	Gazette Number: LGKZNG47-2023-FEB
3)	Applicant: TP M ID NO. 77032253 Association: MA		4)	Applicant Address: P.O BOX63733 PORT SHEPSTONE 4240
5)	Existing Licence ID NO. NOT APF	e Holder: NOT APPLICABLE LICABLE	6)	Existing Licence Holder Address: NOT APPLICABLE
7)	Type of applicat	ion: NEW OPERATING LICENCE	8)	Operating Licence Number: NOTAVAILABLE
9)	Vehicle Type: M	INIBUS	10)	1 X 15 (SEATED) + 0 (STANDING)
11)	Region: UGU-O	GWINI		
12.1	22067A22067A00	0052281 - MADLALA TO PORT SHEPSTONE		
	FROM MADLALA TAXI RANK, INTO D686, PASS KWAMHLAHLANE, MADLALA TRIBAL COURT, DENVE ZOAR, IDOMBA, DEH'S TUCK SHOP, EMOYENI STORE, KWAHULLEY AND JOKO, INTO P344 INTO N2 AND PASS MELVILLE, SUNWICH PORT, ANERLEY, SEA PARK UMTENTWENI GOLF COURSE, INTO RYDER STREET AND PROCEED INTO PORT SHEPSTONE. OFFLOAD AND RETURN ALONG FORWARD ROUTE IN RESERVE.			
12.2	FROM KWAMAD INTO P198 OFFI		PROCEED ALO	SCHOOL,KWAMABHEJE,NTIWA,GWABABENI,ESIKHALENI INTO D365 NG P464 INTO MANDELA DRIVE DIRECT TO PORT SHEPSTONE X.

	<b>transport</b> Department: Transport Province of KwaZulu-Natal		GAZETTE LGKZNG47-2023-FEB REGION: ALL		
1)	Application Number: APP0150962	2)	Gazette Number: LGKZNG47-2023-FEB		
3)	Applicant: TP MADLALA ID NO. 7703225376088 Association: MADLALA TAXI OWNERS ASSOCIATION	4)	Applicant Address: P.O BOX63733 PORT SHEPSTONE 4240		
5)	Existing Licence Holder: NOT APPLICABLE ID NO. NOT APPLICABLE	6)	Existing Licence Holder Address: NOT APPLICABLE		
7)	Type of application: NEW OPERATING LICENCE	8)	Operating Licence Number: NOTAVAILABLE		
9)	Vehicle Type: MINIBUS	10)	1 X 15 (SEATED) + 0 (STANDING)		
11)	Region: UGU-OGWINI				
12.1	22067A22067A00052281 - MADLALA TO PORT SHEPSTONE FROM MADLALA TAXI RANK, INTO D686, PASS KWAMHLAHLANE, MADLALA TRIBAL COURT, DENVE ZOAR, IDOMBA, DEH'S TUCK SHOP, EMOYENI STORE, KWAHULLEY AND JOKO, INTO P344 INTO N2 AND PASS MELVILLE, SUNWICH PORT, ANERLEY, SEA PARK UMTENTWENI GOLF COURSE, INTO RYDER STREET AND PROCEED INTO PORT SHEPSTONE. OFFLOAD AND RETURN ALONG FORWARD ROUTE IN RESERVE.				
12.2	220BGM22067A00193646 - KWAMADLALA TO PORT SHEPSTONE FROM KWAMADLALA TAXI RANK TO D940 PICKING UP: ST SOLANUS,SOZABE HIGH SCHOOL,KWAMABHEJE,NTIWA,GWABABENI,ESIKHALENI INTO D365 INTO P198 OFFLOAD ,AND PICK UP LOUISIANA,BASTONEDRIFT AND PROCEED ALONG P464 INTO MANDELA DRIVE DIRECT TO PORT SHEPSTONE TAXI RANK OFF LOAD AND RETURN,PICKING UP BACK TO KWAMADLALA TAXI RANK.				

2	transport         Department:         Transport         Province of KwaZulu-Natal		GAZETTE LGKZNG47-2023-FEB REGION: ALL				
1)	Application Number: APP0150963	2)	Gazette Number: LGKZNG47-2023-FEB				
3)	Applicant: Z NGEMA ID NO. 8312130656086 Association: QOLOQOLO TAXI ASSOCIATION	4)	Applicant Address: P.O BOX 10719 UMZINTO 4200				
5)	Existing Licence Holder: NOT APPLICABLE ID NO. NOT APPLICABLE	6)	Existing Licence Holder Address: NOT APPLICABLE				
7)	Type of application: NEW OPERATING LICENCE	8)	Operating Licence Number: NOTAVAILABLE				
<del>)</del> )	Vehicle Type: MINIBUS	10)	1 X 15 (SEATED) + 0 (STANDING)				
1)	Region: UGU-OGWINI						
12.1	22066V2206LS10056319 - UMZINTO TO QOLOQOLO						
12.2	FROM APPROVED TAXI RANK LOAD AND PROCEED WITH P197 AND I 22067A2206LS10056323 - PORT SHEPSTONE TO QOLOQOLO	PROCEED WITH	I P75 TO QOLOQOLO LOCATION.				
2.2	FROM APPROVED TAXI RANK LOAD AND PROCEED WITH R102 PROC						
12.3	2206LS22066V10056333 - NOMOYI TO UMZINTO	JEED SPOFU R	JAD TO LELLAS DRIFTS TO QUEUQUEU LUCATION.				
	FROM APPROVED TAXI RANK LOAD AND PROCEED WITH D955 TO L		PROCEED WITH D955 TO HELLOS TO LIMZINTO TAXI BANK				
2.4	2206LS2206LS00056318 - EMADUNGENI TO DURBAN.						
	TAXI RANK DROP OFF ONLY PROCEED WITH P22 PROCEED WITH P2	FROM EMADUNGENI PICK UP PROCEED WITHI UMGAI ROAD PICK UP PROCEED WITH ROAD P75 PICK UP PROCEED WITH ROAD P197 VIA UMZINTO TAXI RANK DROP OFF ONLY PROCEED WITH P22 PROCEED WITH P23 ROAD VIA SCOTBURGH DROP OFF ONLY PROCEED WITH N2 FREEWAY VIA ISIPINGO THROUGH JOYNER ROAD PROCEED WITH M35 DROP OFF ONLY PROCEED WITH M35 DROP OFF ONLY PROCEED WITH PROSPECTON ROAD					
2.5	2206LS2206LS00056320 - DURBAN TO QOLOQOLO.						
	FROM APPROVE TAXI RANK LOAD AND PROCEED WITH M4 PROCEED WITH N2 SOUTH AND PROCEED WITH P197 TO P75 AND QOLOQOLO GET TO LOCATION.						
2.6	2206LS2206LS00056322 - TURTON TO QOLOQOLO.						
	FROM APPROVED TAXI RANK LOAD AND PROCEED TO SPOFU ROAD	PROCEED WIT	TH LELLOS DRIFT 5 TO QOLOQOLO LOCATION.				
2.7	2206LS2206LS00056324 - DURBAN TO NOMOYI FROM APPROVED TAXI RANK LOAD AN PROCEED N2 SOUTH AND PROCEED WITH M4 PROCEED N2 SOUTH AND PROCEED WITH P197 TO P75 AND						
2.8	2206LS2206LS00056325 - DURBAN TO EMADUNGENI	PROCEED WITH LELLOS DRIFT 5 TO D955 TO NOMOYI LOCATION.					
	FROM APPROVED TAXI RANK LOAD AND PROCEED WITH M4 PROCE TO MADUNGENI ROAD TO MADUNGENI AREA.	ED WITH N2 SC	OUTH PROCEED WITH P197 TO P75 PROCEED WITH UMGAI ROAD				
12.9	2206LS2206LS00056328 - DADENI TO DURBAN						
	FROM APPROVED TAXI RANK LOAD AND PROCEED WITH D955 PROC DURBAN TO WARWICK AVENUE.	CEED LELLOS D	RIFT TO P75 PROCEED WITH N2 NORTH PROCEED WITH M4				
	2206LS2206LS00056329 - HYMAN TO TURTON						
2.10	FROM APPROVED TAXI LOAD PROCEED WITH LELLOS DRIFT 5 PROC	CEEWD WITH SI	POFU BOAD TO TUBTON LOCATION.				
2.10	1 2206LS2206LS00056330 - LELLOS DRIFT TO TURTON						
2.11	FROM APPROVED TAXI RANK LOAD PROCEED WITH LELLOS DRIFT (	5 TO SPOFU RO					
	2206LS2206LS00056331 - LELLOS DRIFT TO DURBAN FROM APPROVED TAXI RANK AND PROCEED EITH LELLOS DRIFT 5 F		AD PROCEED TO TURTON LOCATION.				
2.11	2206LS2206LS00056331 - LELLOS DRIFT TO DURBAN FROM APPROVED TAXI RANK AND PROCEED EITH LELLOS DRIFT 5 F N2 FREEWAY PROCEED WITH M4 TO WARWICK TAXI RANK.		AD PROCEED TO TURTON LOCATION.				
2.11	2206LS2206LS00056331 - LELLOS DRIFT TO DURBAN FROM APPROVED TAXI RANK AND PROCEED EITH LELLOS DRIFT 5 F N2 FREEWAY PROCEED WITH M4 TO WARWICK TAXI RANK.	PROCEED WITH	AD PROCEED TO TURTON LOCATION.				
2.11 2.12 2.13	2206LS2206LS00056331 - LELLOS DRIFT TO DURBAN FROM APPROVED TAXI RANK AND PROCEED EITH LELLOS DRIFT 5 F N2 FREEWAY PROCEED WITH M4 TO WARWICK TAXI RANK. 2206LS2206LS00056332 - EMADUNGENI TO UMGOHA FROM APPROVED TAXI RANK LOAD AND PROCEED WITH MADUNGE	PROCEED WITH	AD PROCEED TO TURTON LOCATION.				
2.11 2.12 2.13	2206LS2206LS00056331 - LELLOS DRIFT TO DURBAN FROM APPROVED TAXI RANK AND PROCEED EITH LELLOS DRIFT 5 F N2 FREEWAY PROCEED WITH M4 TO WARWICK TAXI RANK. 2206LS2206LS00056332 - EMADUNGENI TO UMGOHA FROM APPROVED TAXI RANK LOAD AND PROCEED WITH MADUNGE	PROCEED WITH	AD PROCEED TO TURTON LOCATION.				
2.11 2.12 2.13 2.14	2206LS2206LS00056331 - LELLOS DRIFT TO DURBAN         FROM APPROVED TAXI RANK AND PROCEED EITH LELLOS DRIFT 5 F         N2 FREEWAY PROCEED WITH M4 TO WARWICK TAXI RANK.         2206LS2206LS00056332 - EMADUNGENI TO UMGOHA         FROM APPROVED TAXI RANK LOAD AND PROCEED WITH MADUNGE         2206LS2206SH10056326 - QOLOQOLO TO SCOTTBURGH         FROM APPROVED TAXI RANK LOAD PROCEED WITH P75 PICK UP PF         TAXI RANK.	PROCEED WITH	AD PROCEED TO TURTON LOCATION.				
2.11 2.12 2.13 2.14 2.15	2206LS2206LS00056331 - LELLOS DRIFT TO DURBAN         FROM APPROVED TAXI RANK AND PROCEED EITH LELLOS DRIFT 5 F         N2 FREEWAY PROCEED WITH M4 TO WARWICK TAXI RANK.         2206LS2206LS00056332 - EMADUNGENI TO UMGOHA         FROM APPROVED TAXI RANK LOAD AND PROCEED WITH MADUNGE         2206LS2206SH10056326 - QOLOQOLO TO SCOTTBURGH         FROM APPROVED TAXI RANK LOAD PROCEED WITH P75 PICK UP PF         TAXI RANK.         2206SH2206LS10056327 - SCOTTBURGH TO QOLOQOLO         FROM APPROVED TAXI TRANK LOAD PROCEED WITH P23 TO P22 PF	PROCEED WITH	AD PROCEED TO TURTON LOCATION. I D955 BHOBHWENI LOATION PROCEED TO R102 PROCEED WITH EED WITH P75 TO P197 PROCEED TO UMHOHA TAXI RANK. P197VIA UMZINTO PROCEED WITH P22 TO P23 TO SCOTTBURGH				
2.11 2.12 2.13 2.14	2206LS2206LS00056331 - LELLOS DRIFT TO DURBAN         FROM APPROVED TAXI RANK AND PROCEED EITH LELLOS DRIFT 5 F         N2 FREEWAY PROCEED WITH M4 TO WARWICK TAXI RANK.         2206LS2206LS00056332 - EMADUNGENI TO UMGOHA         FROM APPROVED TAXI RANK LOAD AND PROCEED WITH MADUNGE         2206LS2206SH10056326 - QOLOQOLO TO SCOTTBURGH         FROM APPROVED TAXI RANK LOAD PROCEED WITH P75 PICK UP PF         TAXI RANK.         2206SH2206LS10056327 - SCOTTBURGH TO QOLOQOLO         FROM APPROVED TAXI TRANK LOAD PROCEED WITH P23 TO P22 PF	PROCEED WITH	AD PROCEED TO TURTON LOCATION. I D955 BHOBHWENI LOATION PROCEED TO R102 PROCEED WITH EED WITH P75 TO P197 PROCEED TO UMHOHA TAXI RANK. P197VIA UMZINTO PROCEED WITH P22 TO P23 TO SCOTTBURGH				
2.11 2.12 2.13 2.14 2.15	2206LS2206LS00056331 - LELLOS DRIFT TO DURBAN         FROM APPROVED TAXI RANK AND PROCEED EITH LELLOS DRIFT 5 F         N2 FREEWAY PROCEED WITH M4 TO WARWICK TAXI RANK.         2206LS2206LS00056332 - EMADUNGENI TO UMGOHA         FROM APPROVED TAXI RANK LOAD AND PROCEED WITH MADUNGE         2206LS2206SH10056326 - QOLOQOLO TO SCOTTBURGH         FROM APPROVED TAXI RANK LOAD PROCEED WITH P75 PICK UP PF         TAXI RANK.         2206SH2206LS10056327 - SCOTTBURGH TO QOLOQOLO         FROM APPROVED TAXI TRANK LOAD PROCEED WITH P23 TO P22 PF         2209WC22066V10055990 - QOLOQOLO TO UMZINTO.         FROM QOLOQOLO TAXI RANK PICK UP AND PROCEED WITH ROAD F	PROCEED WITH NI ROAD PROC ROCEED WITH F	AD PROCEED TO TURTON LOCATION. I D955 BHOBHWENI LOATION PROCEED TO R102 PROCEED WITH EED WITH P75 TO P197 PROCEED TO UMHOHA TAXI RANK. 2197VIA UMZINTO PROCEED WITH P22 TO P23 TO SCOTTBURGH 2197 TO P75 TO QOLOQOLO LOACTION.				



Department: Transport **Province of KwaZulu-Natal** 

#### GAZETTE LGKZNG47-2023-FEB

**REGION: ALL** 

FROM QOLOQOLO TAXI RANK PICK UP AND PROCEED WITH P197 ROAD, FROM P19 TO N2 FREEWAY PROCEEDING TO DURBAN JOYNER ROAD DROP OFF ONLY PROCEED TO M35 ROAD DROP OFF ONLY PROCEED WITH PROSPECTON ROAD JOINING OLD MAIN ROAD ISIPINGO JOINING M35 DROP OFF ONLY PROCEED TO R102 DROP OFF ONLY PROCEED WITH HIMALAYA ROAD DROP OFF ONLY PROCEED TO M4 FREEWAY TO DURBAN RANK IN WARWICK AVENUE AND RETURN USING M4 FREEWAY BACK TO N2 DIRECT AND RETURN TO KWA QOLOQOLO.
2209WC2206LS00055995 - NOMOYI TO DURBAN
FROM NOMOYI /SNAGQU PICK UP AND PROCEED WITH D955 ROAD PICK UP PROCEED WITH LELLOS DRIFT 5 PICK UP A PROCEED WITH ROAD P75 PICK UP AND PROCEED WITH ROAD P197 INTO UMZINTO TAXI RANK, DROP OFF ONLY WITH ROAD P22 JOIN P23 ROAD INTO SCOTTBURGH TAXI RANK DROP OFF ONLY PROCEED WITH N2 FREEWAY INTO ISIPINGO DROP OFF ONLY, PROCEED WITH JOYNER ROADE DROP OFF ONLY PROCEED WITH M35 DROP OFF ONLY, CROSS PROSPECTON ROAD WITH RANA ROAD DROP OFF ONLY PROCEED WITH M35 DROP OFF ONLY CROSS PROSPECTON ROAD WITH RANA ROAD DROP OFF ONLY PROCEED.
2209WC2209WC00055992 - QOLOQOLO TO TURTON
FROM QOLOQOLO PROCEED WITH P75 PICK UP AND PROCEED WITH LELLOS DRIFT 5 PICK UP PROCEED WITH SPOFU ROAD PICK UP AND PROCEED TO TURTON RANK AND LOAD BACK TO QOLOQOLO.

		<b>transport</b> Department: Transport Province of KwaZulu-Natal		GAZETTE LGKZNG47-2023-FEB REGION: ALL
1)	Application Nun	nber: APP0150965	2)	Gazette Number: LGKZNG47-2023-FEB
3)	Applicant: TP M ID NO. 77032253 Association: MA		4)	Applicant Address: P.O BOX63733 PORT SHEPSTONE 4240
5)	Existing Licence ID NO. NOT APF	e Holder: NOT APPLICABLE LICABLE	6)	Existing Licence Holder Address: NOT APPLICABLE
7)	Type of applicat	ion: NEW OPERATING LICENCE	8)	Operating Licence Number: NOTAVAILABLE
9)	Vehicle Type: M	INIBUS	10)	1 X 15 (SEATED) + 0 (STANDING)
11)	Region: UGU-O	GWINI		
12.1	22067A22067A00052281 - MADLALA TO PORT SHEPSTONE			
	FROM MADLALA TAXI RANK, INTO D686, PASS KWAMHLAHLANE, MADLALA TRIBAL COURT, DENVE ZOAR, IDOMBA, DEH'S TUCK SHOP, EMOYENI STORE, KWAHULLEY AND JOKO, INTO P344 INTO N2 AND PASS MELVILLE, SUNWICH PORT, ANERLEY, SEA PARK UMTENTWENI GOLF COURSE, INTO RYDER STREET AND PROCEED INTO PORT SHEPSTONE. OFFLOAD AND RETURN ALONG FORWARD ROUTE IN RESERVE.			
12.2	220BGM22067A00193646 - KWAMADLALA TO PORT SHEPSTONE FROM KWAMADLALA TAXI RANK TO D940 PICKING UP: ST SOLANUS,SOZABE HIGH SCHOOL,KWAMABHEJE,NTIWA,GWABABENI,ESIKHALENI INTO D365 INTO P198 OFFLOAD ,AND PICK UP LOUISIANA,BASTONEDRIFT AND PROCEED ALONG P464 INTO MANDELA DRIVE DIRECT TO PORT SHEPSTONE TAXI RANK OFF LOAD AND RETURN,PICKING UP BACK TO KWAMADLALA TAXI RANK.			

	<b>transport</b> Department: Transport Province of KwaZulu-Natal		GAZETTE LGKZNG47-2023-FEB REGION: ALL	
1)	Application Number: APP0150966	2)	Gazette Number: LGKZNG47-2023-FEB	
3)	Applicant: TP MADLALA ID NO. 7703225376088 Association: MADLALA TAXI OWNERS ASSOCIATION	4)	Applicant Address: P.O BOX63733 PORT SHEPSTONE 4240	
5)	Existing Licence Holder: NOT APPLICABLE ID NO. NOT APPLICABLE	6)	Existing Licence Holder Address: NOT APPLICABLE	
7)	Type of application: NEW OPERATING LICENCE	8)	Operating Licence Number: NOTAVAILABLE	
9)	Vehicle Type: MINIBUS	10)	1 X 15 (SEATED) + 0 (STANDING)	
11)	Region: UGU-OGWINI			
12.1	22067A22067A00052281 - MADLALA TO PORT SHEPSTONE FROM MADLALA TAXI RANK, INTO D686, PASS KWAMHLAHLANE, MADLALA TRIBAL COURT, DENVE ZOAR, IDOMBA, DEH'S TUCK SHOP, EMOYENI STORE, KWAHULLEY AND JOKO, INTO P344 INTO N2 AND PASS MELVILLE, SUNVICH PORT, ANERLEY, SEA PARK UMTENTWENI GOLF COURSE, INTO RYDER STREET AND PROCEED INTO PORT SHEPSTONE. OFFLOAD AND RETURN ALONG FORWARD ROUTE IN RESERVE.			
12.2	220BGM22067A00193646 - KWAMADLALA TO PORT SHEPSTONE FROM KWAMADLALA TAXI RANK TO D940 PICKING UP: ST SOLANUS,SOZABE HIGH SCHOOL,KWAMABHEJE,NTIWA,GWABABENI,ESIKHALENI INTO D365 INTO P198 OFFLOAD ,AND PICK UP LOUISIANA,BASTONEDRIFT AND PROCEED ALONG P464 INTO MANDELA DRIVE DIRECT TO PORT SHEPSTONE TAXI RANK OFF LOAD AND RETURN,PICKING UP BACK TO KWAMADLALA TAXI RANK.			

		<b>transport</b> Department: Transport Province of KwaZulu-Natal		GAZETTE LGKZNG47-2023-FEB REGION: ALL
1)	Application Num	nber: APP0150969	2)	Gazette Number: LGKZNG47-2023-FEB
3)	Applicant: VS G ID NO. 70092707 Association: NO	14086	4)	Applicant Address: PO BOX 26 ULUNDI 3838
5)	Existing Licence Holder: NOT APPLICABLE ID NO. NOT APPLICABLE		6)	Existing Licence Holder Address: NOT APPLICABLE
7)	Type of applicat	ion: NEW OPERATING LICENCE	8)	Operating Licence Number: NOTAVAILABLE
9)	Vehicle Type: M	ETERED TAXI	10)	1 X 0-8 (SEATED) + 0 (STANDING)
11)	Region: ZULULA	ND		
12.1	KZPRERC275528	2 - FROM ULUNDI PLAZA TO VARIOUS DESTINAT	TION POINTS WITHI	N A FIFTY (50) KILOMETERS RADIUS AND RETURN.

LEFT INTO ROAD NUMBER P188 BECOMING R102 SCOTTBURGH DIRECTION THEN FOLLOW THR ROUTE AS STATED IN ROUTE 1 DESTINATION POINTS REVERSE ROUTE:	Г <b>Е</b> 3-FEB		
<ul> <li>Applicant: DE SHOZI</li> <li>Applicant: DE SHOZI</li> <li>Association: VULAMEHLO TAXI OWNERS ASSOCIATION</li> <li>SCOTTSBURGH</li> <li>SCOTTSBURGH&lt;</li></ul>			
<ul> <li>ID NO. 5905280881082</li> <li>Association: VULAMEHLO TAXI OWNERS ASSOCIATION</li> <li>SCOTTSBURGH 4180</li> <li>Existing Licence Holder: BA SHOZI</li> <li>Existing Licence Holder: BA SHOZI</li> <li>Existing Licence Holder: BA SHOZI</li> <li>ID NO. 5606215716084</li> <li>Existing Licence Holder: BA SHOZI</li> <li>Type of application: DECEASED TRANSFER AND NEW OPERATING</li> <li>Operating Licence Number: LGKZN100 LICENCE</li> <li>Vehicle Type: MINIBUS TAXI</li> <li>10)</li> <li>1 X 9-16 (SEATED) + 0 (STANDING)</li> <li>Region: UGU-OGWINI</li> <li>2007422060/10055289 - TSHEKOMBE TO UMZINTO</li> <li>FROM PICK-UP POINTS IN SETTLEMENTS SUCH AS ESIKEBHENI, OIKO, LEMBE, MANDLAKAPHELI, ETC, THEN TRAVEL ALONG MU UMMARKED ROADS SUCH AS D1109, D1068, D1069, ETC, PROCED ALONG ROAD NUMBER P770 AND PICK-UP POINTS IN SETTLEMENTS SUCH AS ESIKEBHENI, OIKO, LEMBE, MANDLAKAPHELI, ETC, THEN TRAVEL ALONG MU UMMARKED ROADS SUCH AS D1109, D1068, D1069, ETC, PROCED ALONG ROAD NUMBER P770 AND PICK-UP POINTS IN SETTLEMENTS SUCH AS ESIKEBHENI, OIKO, LEMBE, MANDLAKAPHELI, ETC, THEN TRAVEL ALONG MU UMMARKED ROADS SUCH AS D1109, D1068, D1069, ETC, PROCED ALONG ROAD NUMBER P7107 WHICH LEADS TO AMANDAWE JUCTION TAXI RANK THEN DRIVE ALONG ROAD NUMBER P7107 WHICH LEADS TO AMANDAWE JUCTION TAXI RANK THEN DRIVE ALONG ROAD NUMBER P7107 WHICH LEADS TO AMANDAWE JUCTION TAXI RANK TURN RIGHT INTO MAIN ROAD BECOMING ROAD NUMBER P197 /3 THEN DRIVE BACKWARDS USING ROUTE.</li> <li>22058L22058H00055297 - AMANDAWE TO SCOTTBURGH</li> <li>FROM MANDAWE JUCTION TAXI RANK PROCEED ALONG R102/ P188 TURN RIGHT INTO R102 SCOTTBURGH DIRECTION THEN I THEN PARK IN THE XI RANK IN CONT PASSENGERS WHOSE DESTINATION POINTS IS PARK RYNE, PROCEED ALONG R102 /P188 TURN RIGHT INTO R102 SCOTTBURGH DIRECTION THEN THEN PARSENGERS USING THE ROAD R102 TO AHTH STREET AND DRIVE STANGHT THEN TURN LEFT INTO R102 AND FOLL PARK RYNE, PROCED LEFT ALONG R102 AND AHTH STREET AND DRIVE STANGHT THEN TOR THEN TART</li></ul>	B		
<ul> <li>Existing Licence Holder: BA SHOZI</li> <li>Existing Licence Holder: BA SHOZI</li> <li>D NO. 5606215716084</li> <li>EXISTING Licence Holder Address: PO BOX 204 UNX2010 (WWA:2010 NATAL 4200</li> <li>Type of application: DECEASED TRANSFER AND NEW OPERATING LICENCE</li> <li>Vehicle Type: MINIBUS TAXI</li> <li>10) 1 X 9-16 (SEATED) + 0 (STANDING)</li> <li>Region: UGU-OGWINI</li> <li>12.1</li> <li>22067422066V10055288 - TSHEKOMBE TO UMZINTO</li> <li>FROM PICK-UP POINTS IN SETTLEMENTS SUCH AS ESIKEBHENI, OIKO, LEMEE, MANDLAKAPHELI, ETC, THEN TRAVEL ALONG MU UMMARKED ROADS SUCH AS D1109, D1088, D1089, ETC, PROCEED ALONG ROAD NUMBER P77 AND PICK-UP PASSENGERS AT F PROM 700 MD PIGE THEN SET DOWN HASSENGERS OF DERPARTING TO UMZINTO.</li> <li>FROM PICK-UP POINTS IN SETTLEMENTS SUCH AS ESIKEBHENI, OIKO, LEMEE, MANDLAKAPHELI, ETC, THEN TRAVEL ALONG MU UMMARKED ROADS SUCH AS D1109, D1088, D1089, ETC, PROCEED ALONG ROAD NUMBER P77 AND PICK-UP PASSENGERS AT F PROM 70 AND PIGE THEN SET DOWN HASSENGERS OF DERPARTING TO UMZIATO. DRIVE ALONG PHO7 D SECONMORIANI AND TURN RIGHT INTO ROAD NUMBER R16 AND DRIVE BACK USING MAIN ROAD AND THEN RIGHT INTO THE TAXI RANK IN UMZINTO REVERSE ROUTE.</li> <li>FROM UMZINTO TAXI RANK TURN RIGHT INTO MAIN ROAD BECOMING ROAD NUMBER P197 /3 THEN DRIVE BACKWARDS USING ROUTE</li> <li>22065122065H00055297 - AMANDAWE TO SCOTTBURGH</li> <li>PROM AMANDAWE UCTION TAXI RANK PROCEED ALONG R102/ P188 TURN RIGHT INTO R102 SCOTTBURGH DIRECTION THEN I THEN PARK IN THE TAXI RANK IN SCOTTBURGH</li> <li>PROM PURPORT CICLE THEN DOWN PASSENGERS WHOSE DESTINATION POINTS IS PARK PINE, PROCEED ALONG AIRTH STREE STREET TRAFFIC CICLE THEN DOWN PASSENGERS WHOSE DESTINATION POINT IS PARK RIVE, PROCEED ALONG AIRTH STREET AND P188 THEN PROCEED LEFT ALONG R102 AND DIVE STANGINT INTO PARK RYNE TAXI RANK ON THE LEFT INTO R102 AND FOIL STREET TRAFFIC CICLE THEN DOWN PASSENGERS WHOSE DESTINATION POINT IS PARK RIVE, PROCEED ALONG AIRTH STREE PASSENGERS USING THE</li></ul>			
<ul> <li>7) Type of application: DECEASED TRANSFER AND NEW OPERATING 8) Operating Licence Number: LGKZN101 LICENCE</li> <li>9) Vehicle Type: MINIBUS TAXI</li> <li>10) 1 X 9-16 (SEATED) + 0 (STANDING)</li> <li>11) Region: UGU-OGWINI</li> <li>12.1 22067422066V10055288 - TSHEKOMBE TO UMZINTO</li> <li>FROM PICK-UP POINTS IN SETTLEMENTS SUCH AS ESIKEBHENI, QIKO, LEMBE, MANDLAKAPHELI, ETC, THEN TRAVEL ALONG MU UNMARKED ROADS SUCH AS DIO80, ETC, PROCEED ALONG ROAD NUMBER P77 AND PICK-UP PASSENGERS AT E RANK THEN DRIVE ALONG ROAD NUMBER P770 AND JOIN ROAD NUMBER P770 MICK-UP PASSENGERS AT E RANK THEN DRIVE ALONG ROAD NUMBER P770 AND JOIN ROAD NUMBER P773 MD PICK-UP PASSENGERS AT E DWN PASSENGERS OF DERPARTING TO UMZINTO. DRIVE ALONG P1977 3 BTCONING MAIN ROAD NUMBER P1973 WICH LEADS TO AMANDAWE JUCTION TAXI PANK TURN RIGHT INTO ROAD NUMBER P1970 WICH LEADS TO AMANDAWE JUCTION TAXI PANK IN HIB TAXI RANK TO NO PASSENGERS OF DERPARTING TO UMZINTO. DRIVE ALONG P1977 3 DECOMING MAIN ROAD ROUTE.</li> <li>12.2 2206SL2206SH00055297 - AMANDAWE TO SCOTTBURGH</li> <li>FROM AMANDAWE JUCTION TAXI RANK PROCEED ALONG R102/ P188 TURN RIGHT INTO R102 SCOTTBURGH DIRECTION THEN I THE TAXI RANK IN SCOTTBURGH.</li> <li>REVERSE ROUTE:</li> <li>FOR PURPCSE OF SETTING DOWN PASSENGERS WHOSE DESTINATION POINTS IS PARK RYNE, PROCEED ALONG AIRTH STREET FOR PURPCSE OF SETTING DOWN PASSENGERS WHOSE DESTINATION POINTS IS PARK RYNE, PROCEED ALONG AIRTH STREET STREET THAFFIC CIRCLE THEN DRIVE BACK INTO AIRTH STREET AND DRIVE STRAIGHT THEN TURN LEFT INTO R102 AND FOLL PORWARS ROUTE: NE REVERSE ROUTE:</li> <li>SZ06SP22085H10055299 - AMAHLONGWA RUBAL AREA ALONG ALL UNMARKED ROADS WHICH LEAD TO THE MAIN ROAD NUMB LEFT INTO ROAD NUMBER P182 ADD ROINT.</li> <li>12.3 2206SP22085H10055299 - AMAHLONGWA RUBAL AREA ALONG ALL UNMARKED ROADS WHICH LEAD TO THE MAIN ROAD NUMB LEFT INTO ROAD NUMBER P188 THER PORTE P102 ADD ROINT.</li> <li>12.4 22067422086000055312 - MKHUNYA TO UMZINTO</li> <li>FROM PICK-UP POINTS ALONG ALL AREA ALONG ROAD NUMBER P197/ 3 DRIVE BACK TO</li></ul>			
<ul> <li>11) Region: UGU-OGWINI</li> <li>12.1 22067422066V10055288 - TSHEKOMBE TO UMZINTO FROM PICK-UP POINTS IN SETTLEMENTS SUCH AS ESIKEBHENI, OIKO, LEMBE, MANDLAKAPHELI, ETC. THEN TRAVEL ALONG MU UNMARKED ROADS SUCH AS D109, DIGS D1069, ETC, PROCEED ALONG ROAD NUMBER P77 AN DTOK-UP PASSENGERS AT T RANK THEN DRIVE ALONG ROAD NUMBER P770 AND JOIN ROAD NUMBER P773 WHICH LEADS TO AMANDAWE JUCTION TAX PP F1973 AND THIS THEN SET DOWN PASSENGERS OF DOERPARTING TO UMZINTO. DRIVE ALONG P17 / B BECOMING MAIN RO TURN RIGHT INTO ROAD NUMBER R16 AND DRIVE BACK USING MAIN ROAD AND THEN RIGHT INTO THE TAXI RANK IN UMZINTO REVERSE ROUTE.</li> <li>FROM UMZINTO TAXI RANK TURN RIGHT INTO MAIN ROAD BECOMING ROAD NUMBER P197 /3 THEN DRIVE BACKWARDS USING ROUTE.</li> <li>12.2 2206SL2206SH00055297 - AMANDAWE TO SCOTTBURGH</li> <li>FROM AMANDAWE JUCTION TAXI RANK PROCEED ALONG R102/ P188 TURN RIGHT INTO R102 SCOTTBURGH DIRECTION THEN INT HEN PARK IN THE TAXI RANK IN SCOTTBURGH.</li> <li>FOR PURPOSE OF SETTING DOWN PASSENGERS WHOSE DESTINATION POINTS IS PARK RYNE, PROCEED ALONG AIRTH STREET FOR PURPOSE OF SETTING DOWN PASSENGERS WHOSE DESTINATION POINTS IS PARK RYNE, PROCEED ALONG AIRTH STREET FOR PURPOSE OF SETTING DOWN PASSENGERS WHOSE DESTINATION POINTS IS PARK RYNE, PROCEED ALONG AIRTH STREET FOR PURPOSE OF SETTING DOWN PASSENGERS WHOSE DESTINATION POINTS IS PARK RYNE, PROCEED ALONG AIRTH STREET STREET TRAFFIC CIFCLE THEN DRIVE BACK INTO AIRTH STREET AND DRIVE STRAIGHT THEN TURN LEFT INTO R102 AND P101 PARK RYNE, PROCEED LEFT ALONG R102 AND DRIVE STRAIGHT INTO PARK RYNE TAXI RANK ON THE LEFT HAND SIDE. AFTER PASSENGERS USING THE ROAD R102 TO THE STARTING POINT.</li> <li>12.3 22065P22065H10055299 - AMAHLONGWA RURAL AREA ALONG ROAD NUMBER P197/ 3 DRIVE BACK TO ALL PICK-UP POINTS IN RAMELONGWA RURAL AREA ALONG ROAD NUMBER P197/ 3 DRIVE BACK TO ALL PICK-UP POINTS USING ROUTES WHICJ WERE USE IN 12 ABOVE, THEN ALONG ROAD NUMBER P197/ 3 DRIVE BACK TO ALL PICK-UP POINTS USING ROUTES SAME AS THE REVERSE ROUTE IN 12 ABOVE, THEN ALONG ROAD</li></ul>	)03000405		
<ul> <li>FROM PICK-UP POINTS IN SETTLEMENTS SUCH AS ESIKEBHENI, QIKO, LEMBE, MANDLAKAPHELI, ETC, THEN TRAVEL ALONG M. UNMARKED ROADS SUCH AS D1109, D1068, D1099, ETC, PROCEED ALONG ROAD NUMBER P777 AND PICK-UP PASSENGERS AT T PANNK THEN DRIVE ALONG ROAD NUMBER P1770, DIVIT CALONG POLON TAXI PF P1977, AND P188 THEN SET DOWN PASSENGERS OF DERPARTING TO UMZINTO. DRIVE ALONG P197 /3 BECOMING MAIN RO TURN RIGHT INTO ROAD NUMBER R16 AND DRIVE BACK USING MAIN ROAD AND THEN RIGHT INTO THE TAXI RANK IN UMZINTO REVERSE ROUTE.</li> <li>FROM UMZINTO TAXI RANK TURN RIGHT INTO MAIN ROAD BECOMING ROAD NUMBER P197 /3 THEN DRIVE BACKWARDS USING ROUTE.</li> <li>22065L2206SH00055297 - AMANDAWE TO SCOTTBURGH</li> <li>FROM AMANDAWE JUCTION TAXI RANK PROCEED ALONG R102/ P188 TURN RIGHT INTO R102 SCOTTBURGH DIRECTION THEN I THEN PARK IN THE TAXI RANK IN SCOTTBURGH.</li> <li>REVERSE ROUTE:</li> <li>FOR PURPOSE OF SETTING DOWN PASSENGERS WHOSE DESTINATION POINTS IS PARK RYNE, PROCEED ALONG AIRTH STREET FOR PURPOSE OF SETTING DOWN PASSENGERS WHOSE DESTINATION POINTS IS PARK RYNE, PROCEED ALONG AIRTH STREET STREET TRAFFIC CIRCLE THEN DRIVE BACK INTO AIRTH STREET AND DRIVE STRAIGHT THEN TURN LEFT INTO R102 AND FOLL FORWARS ROUTE IN REVERSE, AS STATED ABOVE IN 12. THE DIRECTION WILL EAD BACK TO HE STRAING POINT.</li> <li>12.3 2206SP2206SH10055299 - AMAHLONGWA TO SCOTTBURGH</li> <li>FORM PICK-UP POINTS IN AMAHLONGWA TO SCOTTBURGH</li> <li>FORM PICK-UP POINTS IN AMAHLONGWA RURAL AREA ALONG ROAD NUMBER P197/ 3 DRIVE BACK TO ALL PICK-UP POINTS USING THE ROAD R102 SCOTTBURGH DIRECTION THEN FOLLOW THR ROUTE AS STATED IN ROUTE 1 DESTINATION POINTS IS PARK RYNE.</li> <li>2206SP2206SH10055299 - AMAHLONGWA RURAL AREA ALONG ROAD NUMBER P197/ 3 DRIVE BACK TO ALL PICK-UP POINTS IN ROUTE 1 THE STREET TALFFIC CIRCL THE STREET ALONG R102 AND DIVE STRAIGHT THEN FOLLOW THE ROUTE AS STATED IN ROUTE 1 DESTINATION POINTS IN AMAHLONGWA RURAL AREA ALONG ROAD NUMBER P197/ 3 TURN BACK AT AMANDAW DOF P197/ 3 AND P188 THEN PRO</li></ul>			
<ul> <li>UNMARKED ROADS SUCH AS D1109, D1068, D1069, ETC, PROCEED ALONG ROAD NUMBER P177 AND PICK-UP PASSENGERS AT L RANK THEN DRIVE ALONG ROAD NUMBER P1770 AND JOIN ROAD NUMBER P1977, AND P188 THEN SET DOWN PASSENGERS OF DERPARTING TO UMZINTO. DRIVE ALONG P197 /3 BECOMING MAIN RO TURN RIGHT INTO ROAD NUMBER R16 AND DRIVE BACK USING MAIN ROAD AND THEN RIGHT INTO THE TAXI RANK IN UMZINTO REVERSE ROUTE.</li> <li>FROM UMZINTO TAXI RANK TURN RIGHT INTO MAIN ROAD BECOMING ROAD NUMBER P197 /3 THEN DRIVE BACKWARDS USING ROUTE.</li> <li>2206SL2206SH00055297 - AMANDAWE TO SCOTTBURGH</li> <li>FROM AMANDAWE JUCTION TAXI RANK PROCEED ALONG R102/ P188 TURN RIGHT INTO R102 SCOTTBURGH DIRECTION THEN I THEN PARK IN THE TAXI RANK PROCEED ALONG R102/ P188 TURN RIGHT INTO R102 SCOTTBURGH DIRECTION THEN I THEN PARK IN THE TAXI RANK PROCEED ALONG R102/ P188 TURN RIGHT INTO R102 SCOTTBURGH DIRECTION THEN I THEN PARK IN THE TAXI RANK IN SCOTTBURGH.</li> <li>FROM AMANDAWE JUCTION TAXI RANK PROCEED ALONG R102/ P188 TURN RIGHT INTO R102 SCOTTBURGH DIRECTION THEN I THEN PARK IN THE TAXI RANK IN SCOTTBURGH.</li> <li>REVERSE ROUTE: FOR PURPOSE OF SETTING DOWN PASSENGERS WHOSE DESTINATION POINTS IS PARK RYNE, PROCEED ALONG AIRTH STREIS STREET TRAFFIC CIRCLE THEN DRIVE BACK INTO AIRTH STREET AND DRIVE STRAIGHT THEN TURN LEFT INTO R102 AND FOLL FORWARS ROUTE IN REVERSE, AS STATED DAD VE IN 12. THE DIRECTION WILL LEAD BACK TO THE STARTING POINT IN AMAND PARK RYNE, PROCEED LEFT ALONG R102 AND DRIVE STRAIGHT INTO PARK RYNE TAXI RANK ON THE LEFT HAND SIDE. AFTER PASSENGERS USING THE ROAD R102 TO THE STARTING POINT.</li> <li>2206SP2206SH10055299 - AMAHLONGWA RURAL AREA ALONG ALL UNMARKED ROADS WHICH LEAD TO THE MAIN ROAD NUMB LEFT INTO ROAD NUMBER P188 BECOMING R102 SCOTTBURGH</li> <li>FORM PICK-UP POINTS IN AMAHLONGWA RURAL AREA ALONG ROAD NUMBER P197/ 3 DRIVE BACK TO ALL PICK-UP POINTS USING ROUTES WHICJ WERE USE IN 12 ABOVE. THEN ALONG ROAD NUMBER P197/ 3 DRIVE BACK TO ALL PICK-UP POINTS USING ROUTES WHICJ WERE U</li></ul>			
<ul> <li>FROM UMZINTO TAXI RANK TURN RIGHT INTO MAIN ROAD BECOMING ROAD NUMBER P197 /3 THEN DRIVE BACKWARDS USING ROUTE.</li> <li>12.2 2206SL2206SH00055297 - AMANDAWE TO SCOTTBURGH</li> <li>FROM AMANDAWE JUCTION TAXI RANK PROCEED ALONG R102/ P188 TURN RIGHT INTO R102 SCOTTBURGH DIRECTION THEN I THE TAXI RANK IN SCOTTBURGH.</li> <li>REVERSE ROUTE:</li> <li>FOR PURPOSE OF SETTING DOWN PASSENGERS WHOSE DESTINATION POINTS IS PARK RYNE, PROCEED ALONG AIRTH STREET TRAFFIC CIRCLE THEN DRIVE BACK INTO AIRTH STREET AND DRIVE STRAIGHT THEN TURN LEFT INTO R102 AND FOLL FORWARS ROUTE IN REVERSE, AS STATED ABOVE IN 12. THE DIRECTION WILL LEAD BACK TO THE STARTING POINT IN AMAND PARK RYNE, PROCEED LET ALONG R102 AND DRIVE STRAIGHT INTO PARK RYNE TAXI RANK ON THE LEFT HAND SIDE. AFTER PASSENGERS USING THE ROAD R102 TO THE STARTING POINT.</li> <li>12.3 2206SP2206SH10055299 - AMAHLONGWA RURAL AREA ALONG ALL UNMARKED ROADS WHICH LEAD TO THE MAIN ROAD NUMB LEFT INTO ROAD NUMBER P188 BECOMING R102 SCOTTBURGH DIRECTION THEN FOLLOW THR ROUTE AS STATED IN ROUTE 1 DESTINATION POINTS IN AMAHLONGWA RURAL AREA ALONG ALL UNMARKED ROADS WHICH LEAD TO THE MAIN ROAD NUMB LEFT INTO ROAD NUMBER P188 BECOMING R102 SCOTTBURGH DIRECTION THEN FOLLOW THR ROUTE AS STATED IN ROUTE 1 DESTINATION POINTS IN AMAHLONGWA, RURAL AREA ALONG ALL UNMARKED ROADS WHICH LEAD TO THE MAIN ROAD NUMB LEFT INTO ROAD NUMBER P188 BECOMING R102 SCOTTBURGH DIRECTION THEN FOLLOW THR ROUTE AS STATED IN ROUTE 1 DESTINATION POINTS IN AMAHLONGWA, RURAL AREA ALONG ROAD NUMBER P197/ 3 DRIVE BACK TO ALL PICK-UP POINTS USING ROUTES WHICJ WERE USE IN 12 ABOVE, THEN ALONG ROAD NUMBER P197/ 3 DRIVE BACK TO ALL PICK-UP POINTS USING ROUTES WHICJ WERE USE IN 12 ABOVE, THEN ALONG ROAD NUMBER P197/ 3 DRIVE BACK TO ALL PICK-UP POINTS USING ROUTES WHICJ WERE USE IN 12 ABOVE.</li> <li>12.4 22067422066000055312 - MKHUNYA TO UMZINTO FOR PROCEED ALONG P197/ 3 TURN BACK AT AMANDAW OF P197/ 3 AND P188 THEN PROCEED ALONG P197/ 3 UNTIL ARRIVING AT A DESTINATION POINT.<td>EMSAHWENI TAXI I RANK AT THE CORNER DAD IN UMZINTO AND</td></li></ul>	EMSAHWENI TAXI I RANK AT THE CORNER DAD IN UMZINTO AND		
<ul> <li>ROUTE.</li> <li>12.2 2206SL2206SH00055297 - AMANDAWE TO SCOTTBURGH</li> <li>FROM AMANDAWE JUCTION TAXI RANK PROCEED ALONG R102/ P188 TURN RIGHT INTO R102 SCOTTBURGH DIRECTION THEN I THEN PARK IN THE TAXI RANK IN SCOTTBURGH. REVERSE ROUTE:</li> <li>FOR PURPOSE OF SETTING DOWN PASSENGERS WHOSE DESTINATION POINTS IS PARK RYNE, PROCEED ALONG AIRTH STREI STREET TRAFFIC CIRCLE THEN DRIVE BACK INTO AIRTH STREET AND DRIVE STRAIGHT THEN TURN LEFT INTO R102 AND FOLL FOR WARS ROUTE IN REVERSE, AS STATED ABOVE IN 12. THE DIRECTION WILL LEAD BACK TO THE STARTING POINT IN AMAND PARK RYNE, PROCEED LEFT ALONG R102 AND DRIVE STRAIGHT INTO PARK RYNE TAXI RANK ON THE LEFT HAND SIDE. AFTER PASSENGERS USING THE ROAD R102 TO THE STARTING POINT.</li> <li>12.3 2206SP2206SH10055299 - AMAHLONGWA TO SCOTTBURGH</li> <li>FORM PICK-UP POINTS IN AMAHLONGWA RURAL AREA ALONG ALL UNMARKED ROADS WHICH LEAD TO THE MAIN ROAD NUMB LEFT INTO ROAD NUMBER P188 BECOMING R102 SCOTTBURGH</li> <li>FORM PICK-UP POINTS IN AMAHLONGWA RURAL AREA ALONG ROAD NUMBER P197/ 3 DRIVE BACK TO ALL PICK-UP POINTS USING ROUTES WHICJ WERE USE IN 12 ABOVE, THEN ALONG ROAD NUMBER P197/ 3 DRIVE BACK TO ALL PICK-UP POINTS USING ROUTES WHICJ WERE USE IN 12 ABOVE.</li> <li>12.4 22067422066000055312 - MKHUNYA TO UMZINTO</li> <li>FROM ALL PICK-UP POINTS ALONG ALL MARKED AND UNMARKED ROARDS PROCEED ALONG P197/ 3 TURN BACK AT AMANDAW OF P197/ 3 AND P188 THEN PROCEED ALONG P197/ 3 UNTIL ARRIVING AT A DESTINATION POINT.</li> <li>REVERSE ROUTE: FROM THE TAXI RANK IN UMZINTO DRIVE BACKWARDS THEN PROCEED ALONG TO ALL THE PICK-UP POINTS.</li> <li>12.5 2206SW2206LS00055277 - DUDUDU TO DURBAN</li> <li>FROM DUDUDU TAXI RANK PICK-UP PASSENGERS FROM ALL MAIN SUCH AS D1112 AND OTHER UNMARKED ROADS, THEN DRIVE</li> </ul>			
<ul> <li>FROM AMANDAWE JUCTION TAXI RANK PROCEED ALONG R102/ P188 TURN RIGHT INTO R102 SCOTTBURGH DIRECTION THEN I THEN PARK IN THE TAXI RANK IN SCOTTBURGH.</li> <li>REVERSE ROUTE:</li> <li>FOR PURPOSE OF SETTING DOWN PASSENGERS WHOSE DESTINATION POINTS IS PARK RYNE, PROCEED ALONG AIRTH STREIT STREET TRAFFIC CIRCLE THEN DRIVE BACK INTO AIRTH STREET AND DRIVE STRAIGHT THEN TURN LEFT INTO R102 AND FOLL FOR WARS ROUTE IN REVERSE, AS STATED ABOVE IN 12. THE DIRECTION WILL LEAD BACK TO THE STARTING POINT IN AMAND PARS RYNE, PROCEED LEFT ALONG R102 AND DRIVE STRAIGHT INTO PARK RYNE TAXI RANK ON THE LEFT HAND SIDE. AFTER PASSENGERS USING THE ROAD R102 TO THE STARTING POINT.</li> <li>12.3 2206SP2206SH10055299 - AMAHLONGWA RURAL AREA ALONG ALL UNMARKED ROADS WHICH LEAD TO THE MAIN ROAD NUMB PASSENGERS USING THE ROAD R102 TO THE STARTING POINT.</li> <li>12.3 2206SP2206SH10055299 - AMAHLONGWA RURAL AREA ALONG ALL UNMARKED ROADS WHICH LEAD TO THE MAIN ROAD NUMB LEFT INTO ROAD NUMBER P188 BECOMING R102 SCOTTBURGH</li> <li>FORM PICK-UP POINTS IN AMAHLONGWA RURAL AREA ALONG ROAD NUMBER P197/ 3 DRIVE BACK TO ALL PICK-UP POINTS USING ROUTES WHICH USE IN 12 ABOVE, THEN ALONG ROAD NUMBER P197/ 3 DRIVE BACK TO ALL PICK-UP POINTS USING ROUTES WHICJ WERE USE IN 12 ABOVE.</li> <li>12.4 22067422066000055312 - MKHUNYA TO UMZINTO</li> <li>FROM ALL PICK-UP POINTS ALONG ALL MARKED AND UNMARKED ROARDS PROCEED ALONG P197/ 3 TURN BACK AT AMANDAW OF P197/ 3 AND P188 THEN PROCEED ALONG P197/ 3 UNTIL ARRIVING AT A DESTINATION POINT.</li> <li>REVERSE ROUTE:</li> <li>FROM THE TAXI RANK IN UMZINTO DRIVE BACKWARDS THEN PROCEED ALONG TO ALL THE PICK-UP POINTS.</li> <li>12.5 2206SW2206LS00055277 - DUDUDU TO DURBAN</li> <li>FROM DUDUDU TAXI RANK PICK-UP PASSENGERS FROM ALL MAIN SUCH AS D1112 AND OTHER UNMARKED ROADS, THEN DRIVE</li> </ul>	THE SAME FORWARD		
<ul> <li>THEN PARK IN THE TAXI RANK IN SCOTTBURGH. REVERSE ROUTE:</li> <li>FOR PURPOSE OF SETTING DOWN PASSENGERS WHOSE DESTINATION POINTS IS PARK RYNE, PROCEED ALONG AIRTH STREI STREET TRAFFIC CIRCLE THEN DRIVE BACK INTO AIRTH STREET AND DRIVE STRAIGHT THEN TURN LEFT INTO R102 AND FOLL FORWARS ROUTE IN REVERSE, AS STATED ABOVE IN 12. THE DIRECTION WILL LEAD BACK TO THE STARTING POINT IN AMAND PARK RYNE, PROCEED LEFT ALONG R102 AND DRIVE STRAIGHT INTO PARK RYNE TAXI RANK ON THE LEFT HAND SIDE. AFTER PASSENGERS USING THE ROAD R102 TO THE STARTING POINT.</li> <li>12.3 2206SP2206SH10055299 - AMAHLONGWA TO SCOTTBURGH</li> <li>FORM PICK-UP POINTS IN AMAHLONGWA RURAL AREA ALONG ALL UNMARKED ROADS WHICH LEAD TO THE MAIN ROAD NUMB LEFT INTO ROAD NUMBER P188 BECOMING R102 SCOTTBURGH DIRECTION THEN FOLLOW THR ROUTE AS STATED IN ROUTE 1 DESTINATION POINTS REVERSE ROUTE: SAME AS THE REVERSE ROUTE IN 12 ABOVE, THEN ALONG ROAD NUMBER P197/ 3 DRIVE BACK TO ALL PICK-UP POINTS USING ROUTES WHICJ WERE USE IN 12 ABOVE.</li> <li>12.4 22067422066000055312 - MKHUNYA TO UMZINTO FROM ALL PICK-UP POINTS ALONG ALL MARKED AND UNMARKED ROARDS PROCEED ALONG P197/ 3 TURN BACK AT AMANDAW OF P197/ 3 AND P188 THEN PROCEED ALONG P197/ 3 UNTIL ARRIVING AT A DESTINATION POINT. REVERSE ROUTE: FROM ALL PICK-UP POINTS ALONG ALL MARKED AND UNMARKED ROARDS PROCEED ALONG P197/ 3 TURN BACK AT AMANDAW OF P197/ 3 AND P188 THEN PROCEED ALONG P197/ 3 UNTIL ARRIVING AT A DESTINATION POINT. REVERSE ROUTE: FROM THE TAXI RANK IN UMZINTO DRIVE BACKWARDS THEN PROCEED ALONG TO ALL THE PICK-UP POINTS.</li> <li>12.5 2206SW2206LS00055277 - DUDUDU TO DURBAN FROM DUDUDU TAXI RANK PICK-UP PASSENGERS FROM ALL MAIN SUCH AS D1112 AND OTHER UNMARKED ROADS, THEN DRIV</li> </ul>			
<ul> <li>FORM PICK-UP POINTS IN AMAHLONGWA RURAL AREA ALONG ALL UNMARKED ROADS WHICH LEAD TO THE MAIN ROAD NUMB LEFT INTO ROAD NUMBER P188 BECOMING R102 SCOTTBURGH DIRECTION THEN FOLLOW THR ROUTE AS STATED IN ROUTE 1 DESTINATION POINTS REVERSE ROUTE IN 12 ABOVE, THEN ALONG ROAD NUMBER P197/ 3 DRIVE BACK TO ALL PICK-UP POINTS USING ROUTES WHICJ WERE USE IN 12 ABOVE.</li> <li>12.4 22067422066000055312 - MKHUNYA TO UMZINTO FROM ALL PICK-UP POINTS ALONG ALL MARKED AND UNMARKED ROARDS PROCEED ALONG P197/ 3 TURN BACK AT AMANDAW OF P197/ 3 AND P188 THEN PROCEED ALONG P197/ 3 UNTIL ARRIVING AT A DESTINATION POINT. REVERSE ROUTE: FROM THE TAXI RANK IN UMZINTO DRIVE BACKWARDS THEN PROCEED ALONG TO ALL THE PICK-UP POINTS.</li> <li>12.5 2206SW2206LS00055277 - DUDUDU TO DURBAN FROM ALL MAIN SUCH AS D1112 AND OTHER UNMARKED ROADS, THEN DRIVE</li> </ul>	EET TOWARDS SCOTT LOW THE SAME DAWE JUNCTION. TO		
LEFT INTO ROAD NUMBER P188 BECOMING R102 SCOTTBURGH DIRECTION THEN FOLLOW THR ROUTE AS STATED IN ROUTE 1 DESTINATION POINTS REVERSE ROUTE: SAME AS THE REVERSE ROUTE IN 12 ABOVE, THEN ALONG ROAD NUMBER P197/ 3 DRIVE BACK TO ALL PICK-UP POINTS USING ROUTES WHICJ WERE USE IN 12 ABOVE.         12.4       22067422066000055312 - MKHUNYA TO UMZINTO FROM ALL PICK-UP POINTS ALONG ALL MARKED AND UNMARKED ROARDS PROCEED ALONG P197/ 3 TURN BACK AT AMANDAW OF P197/ 3 AND P188 THEN PROCEED ALONG P197/ 3 UNTIL ARRIVING AT A DESTINATION POINT. REVERSE ROUTE: FROM THE TAXI RANK IN UMZINTO DRIVE BACKWARDS THEN PROCEED ALONG TO ALL THE PICK-UP POINTS.         12.5       2206SW2206LS00055277 - DUDUDU TO DURBAN FROM DUDUDU TAXI RANK PICK-UP PASSENGERS FROM ALL MAIN SUCH AS D1112 AND OTHER UNMARKED ROADS, THEN DRIV			
FROM ALL PICK-UP POINTS ALONG ALL MARKED AND UNMARKED ROARDS PROCEED ALONG P197/3 TURN BACK AT AMANDAW OF P197/3 AND P188 THEN PROCEED ALONG P197/3 UNTIL ARRIVING AT A DESTINATION POINT. REVERSE ROUTE: FROM THE TAXI RANK IN UMZINTO DRIVE BACKWARDS THEN PROCEED ALONG TO ALL THE PICK-UP POINTS. 12.5 2206SW2206LS00055277 - DUDUDU TO DURBAN FROM DUDUDU TAXI RANK PICK-UP PASSENGERS FROM ALL MAIN SUCH AS D1112 AND OTHER UNMARKED ROADS, THEN DRIV	REVERSE ROUTE: SAME AS THE REVERSE ROUTE IN 12 ABOVE, THEN ALONG ROAD NUMBER P197/3 DRIVE BACK TO ALL PICK-UP POINTS USING THE SAME FORWARD		
OF P197/ 3 AND P188 THEN PROCEED ALONG P197/ 3 UNTIL ARRIVING AT A DESTINATION POINT. REVERSE ROUTE: FROM THE TAXI RANK IN UMZINTO DRIVE BACKWARDS THEN PROCEED ALONG TO ALL THE PICK-UP POINTS. 12.5 2206SW2206LS00055277 - DUDUDU TO DURBAN FROM DUDUDU TAXI RANK PICK-UP PASSENGERS FROM ALL MAIN SUCH AS D1112 AND OTHER UNMARKED ROADS, THEN DRIV			
FROM THE TAXI RANK IN UMZINTO DRIVE BACKWARDS THEN PROCEED ALONG TO ALL THE PICK-UP POINTS.           12.5         2206SW2206LS00055277 - DUDUDU TO DURBAN           FROM DUDUDU TAXI RANK PICK-UP PASSENGERS FROM ALL MAIN SUCH AS D1112 AND OTHER UNMARKED ROADS, THEN DRIV	WE JUCTION CORNER		
FROM DUDUDU TAXI RANK PICK-UP PASSENGERS FROM ALL MAIN SUCH AS D1112 AND OTHER UNMARKED ROADS, THEN DRIV			
DRIVE ALONG AS STATED IN ROUTE1 ABOVE.			
ALTERNATIVELY: ALONG P197/3 TURN RIGHT INTO P188 THEN LEFT INTO N2 FREEWAY NORTH AND PROCEED AS STATED IN ROUTE 1 ABOUVE.			
REVERSE ROUTE: FROM NUMBER 68A IN DURBAN DRIVE BACKWARDS AS STATED ABOVE ROUTE 1 THEN ALONG N2 FREEWAY EITHER TURN RIG NUMBER P188 OR TAKE AN OFF RAMP AT UMKOMAAS AND JOIN ROAD NUMBER P78 TOWARDS THE LEFT THEN DRIVE BACK TO POINT USING THE SAME FORWARD ROUTE.			
12.6 2206742206SW10055290 - VULINDLELA RURAL AREA TO UMKOMAAS			
FROM PICK-UP POINTS IN ALL SETTLEMENTS IN VULINDELLA AREA AND TRAVEL ALONG MARKED AND UNMARKED ROADS SUC D736, ETC THEN PROCEED ALONG CROWDER MAIN ROAD AND / OR D1112 TOWARDS DUDUDU PICK-UP PASSENGERS AT TSHE EMSAHWENI TAXI RANK THEN DRIVE BACKWARDS ALONG THE SAME ROADS. FROM CROWDER MAIN ROAD TURN RIGHT INTO /3 THEN LEFT INTO ROAD NUMBERP78 AND PROCEED STRAIGHT THEN RIGHT INTO ROBINSON STREET AND LEFT INTO BISSET AT A CORNER OF PATTERSON STREET AND BISSET STREEET IN UMKOAAS TAXI RANK.	ENKOMBE AREA AND D ROAD NUMBER P197		
REVERSE ROUTE: FROM UMKOMAAS TAXI RANK JOIN PATTERSON STREET BECOMING MACLEAN STREET AND THEN PROCEED ALONG JOINING F EITHER TURN RIGHT INTO CALENDULA AVENUE THEN PROCEED ALONG ROAD NUMBER P78 AND TURN RIGHT INTO P197/3 TH MAIN ROAD USING THE SAME FORWARD ROUTE IN REVERSE.			

		transport	GAZETTE
02		Department:	LGKZNG47-2023-FEB
		Transport	
100	SAUL SAUL	Province of KwaZulu-Nata	REGION: ALL
12.7	2206SL2206LS10	0055295 - AMANDAWE TO DURBAN	
	FROM AMANDA		ING R102 / P188 TURN LEFT INTO N2 FREEWAY TOWARDS NORTH AND DRIVE ALONG AS
	FREEWAY NOR	WE JUNCTION TAXI RANK PROCEED A TH AND THEN PROCEED AS STATED II Y:	
		WE JUNCTION TAXI RANK PROCEED A IT AND JOIN N2 FREEWAY NORTH.	ONG ROAD NUMBER P197/ 3 DRIVE STRAIGHT AND AFTER PASSING SAPPI THEN MAGABHENI.
12.8	2206SW21004R0	00055270 - UMKOMAAS TO DURBAN	
	CONTINUE AND		ATTERSON STREET BECOMING HARVEY ROAD TURN LEFT INTO MOODIE STREET THEN BURGH, AND PROCEED STRAIGHT ALONG R102 NORTH PASSING IIFRACOMBE, AND EITHER TOWARDS NORTH.
	ALTERNATIVEL	Υ.	
	RIGHT INTO N2 PASSENGERS A	ON RAMP PROCEED ALONG N2 FREEV T A DESIGNATED AREA DRIVE BACK FT AGAIN INTO ADAMS ROAD IN AMAN	S EN ROUTE CONTINUE ALONG R102. TURN LEFT INTO R603 (KINGSWAY/WINKLESPRUIT) AND AY THEN LEFT INTO SEADOONE ROAD DOONSIDE OFF RAMP AFTER SETTING DOWN D N2 FREEWAY NORTHWADS. TURN LEFT INTO ADAMS ROAD OFF RAMP AND LEFT INTO LEWIS ZIMTOTI. TURN RIGHT INTO KINGSWAY R102 AND LEFT INTO ADAMS ROAD AND THEN DRIVE
	ALTERNATIVEL	٢,	
	HEATHER ROAD	) AND LEFT AGAIN INTÓ DICKENS ROA ARRIVAL AT PROSPECTON TURN LEFT M35 AND THEN TURN RIGHT INTO PRO	02 KINGSWAY AND THEN PROCEED ALONG R102 PASSING KINGSWAY HISPITAL. LEFT INTO D THEN RIGHT INTO N2 FREEWAY NORTHWARDS AND CONTINUED DRIVING ALONG THE INTO JOYNER ROAD BECOMING JEFFELS ROAD AND PROCEED ALONG THEN TURN RIGHT INTO SPECTON ROAD THEN LEFT INTO N2 FREEWAY NORTHWARDS AND PROCEED ALONG
	ALTERNATIVEL	Υ.	
		D PROSPECTON ROAD AND RIGHT INT TH COAST ROAD TOWARDS MEREBAN	O OLD MAIN ROAD AND RIGHT INTO PRINCE MCWAYIZENI DRIVE. TURN RIGHT INTO M30 THEN K THEN DURBAN.
	ALTERNATEVE	LY,	
	JOIN M4 INKOSI	ALBERT LUTHULI AND CONTINUE DRI	I INTO RANA ROAD THEN THEN LEFT INTO R102 TOWARDS DURBAN. PROCEED ALONG AND ING ALONG M4, OR TURN LEFT INTO AN OFF RAMP NEAR CLAIRWOOD HORSE RACE COURSE RIGHT INTO R102 SOUTH COAST ROAD THEN CARRY ON ALONG R102 SOUTH COAST ROAD.
	ALTERNATIVEL	Υ,	
	INTO BALFOR R R102 EITHER. (A) TURN LEFT I AND FINALLY TU	OAD BECOMING JACOBS ROAD THEN NTO M7 / EDWIN SWALES DRIVE THEN JRN RIGHT INTO BEREA AND JOIN WE	
		7 RIGHT ON M5 TOWARDS UMBILO DI	/DON WARF THEN JOIN MYDON ROAD AND TURN LEFT INTO M11 / MOORE ROAD. ECTION AGAIN INTO UMBILO ROAD BECOMING THEN DRIVE FORWARD AS STATED IN
12.9	2206SW2209WC	00055311 - UMKOMAAS TO UMGABAB	
			ATTERSON STREET BECOMING HARVEY STREET THEN TURN LEFT INTO MOODIE STREET AND LONG PASSING IIFRACOMBE THEN ARRIVE AT UMGABABA.
	REVERSE ROUT		IVE ALONG BACK TO THE STARTING POINT.

		<b>transport</b> Department: Transport Province of KwaZulu-Natal		GAZETTE LGKZNG47-2023-FEB REGION: ALL
1)	Application Num	nber: APP0150968	2)	Gazette Number: LGKZNG47-2023-FEB
3)	Applicant: VS G ID NO. 70092707 Association: NC	14086	4)	Applicant Address: PO BOX 26 ULUNDI 3838
5)	Existing Licence Holder: NOT APPLICABLE ID NO. NOT APPLICABLE		6)	Existing Licence Holder Address: NOT APPLICABLE
7)	Type of applicat	ion: NEW OPERATING LICENCE	8)	Operating Licence Number: NOTAVAILABLE
9)	Vehicle Type: M	ETERED TAXI	10)	1 X 0-8 (SEATED) + 0 (STANDING)
11)	Region: ZULULA	ND		
12.1	KZPRERC275528	32 - FROM ULUNDI PLAZA TO VARIOUS DESTINAT	ION POINTS WITHI	N A FIFTY (50) KILOMETERS RADIUS AND RETURN.

		<b>transport</b> Department: Transport Province of KwaZulu-Natal		GAZETTE LGKZNG47-2023-FEB REGION: ALL
1)	Application Nun	nber: APP0150985	2)	Gazette Number: LGKZNG47-2023-FEB
3)	Applicant: SC H ID NO. 72022054 Association: IN		4)	Applicant Address: P.O BOX 8444 DUNDEE 3000
5)	Existing Licence ID NO. NOT APF	e Holder: NOT APPLICABLE PLICABLE	6)	Existing Licence Holder Address: NOT APPLICABLE
7)	Type of applicat	tion: NEW OPERATING LICENCE	8)	Operating Licence Number: NOTAVAILABLE
9)	Vehicle Type: M	INIBUS	10)	1 X 15 (SEATED) + 0 (STANDING)
11)	Region: AMAJU	BA		
12.1	FROM DANNHAU	0054551 - DANNHAUSER TO NEWCASTLE JSER TAXI PROCEED ENTER N11, TURN RIGHT PASS   I RANK AND RETURN.	BALLENGEICH	PASS KILBARCHEN TURN LEFT, PROCEED ENTER ON ALLEN
12.2			URN LEFT PAS	S HILLTOP FARM TURN LEFT PASS ANNIEVILLE T-JUNCTION
12.3		0054576 - ANNIVILLE TO DANNHAUSER ED TAX RANK AT ANNIVILLE RIGHT INTO HILLTOP FAR	M, RIGHT INTC	STEELFIELD AND PROCEED TO DANNHAUSER TAXI RANK AND
12.4	FROM DANNHAU	0054553 - DANNHAUSER TO LADYSMITH JSER TAXI RANK PROCEED ON MARIE STREET TO N1 RN LEFT TO TAXI RANK AND RETURN.	1 TURN LEFT F	PASS SUNSET HOTEL PASS BLATBACK ENTER LADYSMITH ON
12.5	5 2202BQ2206LS10054554 - DANNHAUSER TO DURBAN FROM DANNHAUSER RANK, PROCEED TO N11 TURN LEFT PASS SUNSET HOTEL PASS BLATBACK LUFORE ENTER LADYSMITH TURN LEFT PROCEED TO PIETERS ENTER N11, TURN LEFT PASS COLENSO PASS ESTCOURT ON ULTRA CITY PASS MOOIRIVER PASS TOLLGATE PASS PIETERMARITZBURG, PINETOWN ENTER DURBAN ON BEREA ROADTURN LEFT ON ALBERT STREET TO WORBAN STATION TAXI RANK AND RETURN.			
12.6		0054548 - DANNHAUSER TO DUNDEE JSER TAXI RANK PASS STEELDRIFT ROAD PASS HATT	TINGSPRUIT EI	NTER DUNDEE ON KARELS ROAD TO DUNDEE TAXI RANK AND
12.7	2202BQ2207BP10054556 - NYANYADU TO DUNDEE FROM NYANYADU TAXI RANK TO DUNDEE PASS SHONGWE NEW MINE ENTERS DUNDEE WILSONS STREET TO TAXI RANK.			
12.8		0054580 - DANNHAUSER TO VRYHEID JSER PASSES DUNDEE, PASS TAY SIDE, STRAIGHT TO	O VRYHEID TA	XI RANK AND RETURN.

		transport			C A ZETTE
235		transport Department:			GAZETTE
		Transport			LGKZNG47-2023-FEB
	ADAILSUNG SAUL	Province of KwaZulu-Natal			REGION: ALL
- /	••	<b>ber:</b> APP0150991	2)		Gazette Number: LGKZNG47-2023-FEB
	Applicant: W NG ID NO. 59040205		4)	)	Applicant Address: PO BOX 2011
	Association: PC	MEROY TAXI ASSOCIATION			POMEROY 3020
	Existing Licence ID NO. NOT APP	Holder: NOT APPLICABLE LICABLE	6)	)	Existing Licence Holder Address: NOT APPLICABLE
7)	Type of applicat	ion: NEW OPERATING LICENCE	8)	,	Operating Licence Number: NOTAVAILABLE
	Vehicle Type: M		10	<b>D)</b>	1 X 15 (SEATED) + 0 (STANDING)
11) 12.1	Region: UMZINY	ATHI			
	LANDMAN STRE HATTINGSPRUIT FROM NEWCAS R103 TO VILLER M2, FROM M2 OI ANDERSON STR COMMISSIONER STREET TURN L RETURN. POMEI ALTERNATIVE 2 TO WILSON STR LANDMAN STRE HATTINGSPRUIT BYPASS, FROM STREET, FROM. TO STANDERTO STREET, FROM	ET (R68), FROM KARL LANDMAN STREET F FOLLOW R621 TO DANNHAUSER, FROM D LE TURN LEFT ONTO R34 (MEMEL), FOLLO S, FROM VILLERS TURN RIGHT ONTO N3, F FF- RAMP ONTO SIEMERT ROAD (M31), FRG EET, FROM ANDERSON STREET TO NUGG STREET TURN RIGHT INTO RISSIK STREE EFT INTO WANDERERS, FROM WANDEREF ROY TO JOHANNESBURG. FROM POMEROY TAXI RANK (SHEPSTONE EET, DUNDEE, FROM WILSON STREET TUF ET (R68), FROM KARL LANDMAN STREET TUF FOLLOW R621 TO DANNHAUSER, FROM D NEWCASTLE BYPASS FOLLOW N11 TO VOI JOUBERT STREET TURN RIGHT INTO DAN I NO (BOTHA STREET, FROM BOTHA STREET ROG STREET EXIT STANDERTON ON R23	FOLLOW R68, FROM F JANNHAUSER FOLLO JW R34 TO MEMEL, F FOLLOW N3 TO HEID JM SIMERT ROAD (M: ET STREET, FROM N T (M9), FROM RISSIK IS TURN LEFT INTO N E STREET) TURN RIG RN LEFT INTO VICTOF OLLOW R68, FROM F JANNHAUSER FOLLO LKSRUS (LAINGSNEK PIENAAR STREET (R T TURN LEFT INTO LC FOLLOW R63 PAS GI JHANNESBURG, FOL	R68 TI W R62 OLLO ELBUI 31) FC UGGE STRE NOOR HT IN RIA ST 868 TU W R62 STRE 543), F DMBAJ REYLI LOW I	<ul> <li>(R68), FROM VICTORIA STREET TURN RIGHT INTO KARL</li> <li>JRN RIGHT INTO R621, FOLLOW R621 TO HATTINGSPRUIT, FROM</li> <li>21 TO N11 TURN RIGHT ONTO N11 FOLLOW N11 TO NEWCASTLE,</li> <li>W R34 TO VREDE, FOLLOW R34 TO COMELIA (R103), FOLLOW</li> <li>RG, FOLLOW N3 TO JOHANNESBURG, FROM N3 TURN LEFT ONTO</li> <li>DULOW INTO END STREET, FROM END STREET OFF RAMP ONTO</li> <li>TT STREET TURN LEFT INTO COMMISSIONER STREET (R24), FROM</li> <li>DTURN RIGHT INTO DEVILLERS STREET, FROM DEVILLERS</li> <li>D STREET JOHANNESBURG RAILWAY STATION TAXI RANK.</li> </ul> TO R33 POMEROY, FOLLOW R33 TO HELPMEKAAR, FOLLOW R33 REET (R68), FROM VICTORIA STREET TURN RIGHT INTO KARL IRN RIGHT INTO R621 FOLLOW R621 TO HATTINGSPRUIT, FROM 21 TO N11, TURN RIGHT N11, FOLLOW N11TO NEWCASTLE ETC), FROM LAINGSNEK STREET TURN RIGHT ONTO R23 FOLLOW R23 ARD STREET, FROM LOMBAARD STREET TURN LEFT INTO KROG NGSTAD, FOLLOW R23 PASS BALFOUR, FOLLOW R23 TO V3 TO JOHANNESBURG, FROM N3 TURN LEFT ONTO M2, FROM M2
12.2		0 SIEMERT ROAD (M31), FROM SIEMERT R 2053078 - POMEROY TO TUGELA FERRY.	IOAD (M31) FOLLOW	INTO	END STREET
	FROM POMERO	Y TAXI (SHEPSTONE STREET) TURN LEFT (	ONTO R33 FOLLOW R	133 TC	TUGELA FERRY TAXI RANK OFF- LOAD & LOAD AND RETURN
12.3	2001BC2207BP1	0053084 - POMEROY TO DUNDEE			
	DUNDEE, FROM				R33 TO HELPMEKAAR, FOLLOW R33 TO WILSON STREET, ROM VICTORIA STREET (R68) TURN LEFT INTO TAXI RANK OFF
12.4	LOAD AND LOAD RIGHT TO KWAL	), ENTANYEZULU OFF LOAD AND LOAD, ST IDIMBI OFF LOAD AND LOAD AND RETURN	RAIGHT TO MACHIJA USING THE SAME RO	NE RO DUTE.	LEFT INTO R33, TURN RIGHT P363(EMZWENI) PASS EMSITHA OFF DAD OFF LOAD AND LOAD, MKHAMU OFF LOAD AND LOAD, TURN
12.5	PASS MOZANE ( DOUGLUS OFF L	OFF LOAD AND LOAD, KWAMAYITHANQAZE OAD AND LOAD, STRAIGHT TO ELENGE OF	OFF LOAD AND LOA	D, FO	DW R33 PASS BHOVINI TURN LEFT TO P32 OFF LOAD AND LOAD, LLOW HELPMEKAAR ROAD (P32) AND TURN LEFT P361 PASS ETURN BACK USING THE SAME ROUTE.
12.6	FROM POMERO	S115184 - POMEROY TO EMTHALENI / TAXI RANK TURN LEFT INTO R33, FOLLO\ S OFF LOAD AND LOAD, PASS EMTHALENI			287, PASS GORDIN OFF LOAD AND LOAD, GO STRAIGHT WITH RETURN USING THE SAME ROUTE.
12.7	PICK AND DROP KWAMNYOVU PI	, FOLLOW P281 PASS KWASHANGASE PICH	K AND DROP, FOLLO	N P28	W R33, TURN RIGHT INTO P281, FOLLOW P281 PASS ESTHUBINI 1 PASS GUNJANE OFF LOAD AND LOAD, FOLLOW P281 PASS A OFF LOAD AND LOAD UP TO EMANGWENI, ESDIBE PICK AND
12.8	FROM POMERO				133 THEN TURN RIGHT INTO P281 PASS ESTHUBINI OFFLOAD AND INYOVU OFFLOAD AND LOAD, PASS EMZWENI PICK AND DROP
12.9	PASS GWAMANI D1273 FOLLOW	DA PICK AND DROP, PASS MAKHANKANÈ P D1273 PASS EMBONGOLWENI PICK AND DI	ICK AND DROP, PASS ROP, PASS ESKHALE	s MQA NI Pic	LEFT INTO R33 FOLLOW R33 TO ROAD FOUR PICK AND DROP, WENI PICK AND DROP, PASS CHWAKA THEN TURN LEFT INTO K AND DROP PASS SEDAKENI PICK AND DROP, PASS D DROP AND RETURN BACK USING THE SAME ROUTE.
12.10	GWAMANDA PIC	K AND DROP, PASS MAKHANKANE PICK AN PASS EMBONGOLWENI PICK AND DROP, P.	ND DROP, PASS MQA	WENI	LEFT INTO R33 FOLLOW R33 UP TO ROAD FOUR PICK AND DROP PICK AND DROP, PASS CHWAKA THEN TURN LEFT INTO D1273 IN RIGHT TO KWAGXOBANYAWO PICK AND DROP AND RETURN
12.11	KZPRERC2802371 - POMEROY TO EMAHLABA FROM POMEROY TAXI RANK (SHEPSTONE STREET) TURN LEFT INTO R33 FOLLOW R33 TO ROUD FOUR PICK AND DROP TURN LEFT INTO P365 GWAMANDA PICK AND DROP PASS MAKHANKANE THEN TURN LEFT P365 PASS NTILI PICK AND DROP PASS EHAWINI, EMNGENI, EMAZABELA, EMAHLABA PICK AND DROP AND RETURN BACK USING THE SAME ROUTE.				
12.12	FROM POMERO AND DROP, PAS PASS EMBONGO	S MAKHANKANE PICK AND DROP, PASS MO	QAWENI PICK AND DE FOLLOW D1273 THE	ROP, I N TUF	3 TO ROAD FOUR PICK AND DROP, FOLLOW GWAMANDA PICK PASS CHWAKA THEN TURN LEFT INTO D1273 FOLLOW D1273 RN RIGHT KWADUMA PICK AND DROP PASS OSIZWENI PICK AND IN BACK USING THE SAME ROUTE.





12.13 KZPRERC2802469 - POMEROY TO GREYTOWN FROM GREYTOWN TAXI RANK (SHEPSTONE STREET) TURN LEFT INTO R33 FOLLOW R33 PASS TUGELA FERRY PASS KOPI, PASS KEATES DRIFT, PASS NGOME AND DROP OFF, FOLLOW R33 THEN TURN RIGHT INTO R74, FOLLOW R74 AND TURN LEFT INTO BELL STREET AND TURN LEFT INTO SARGEANT STREET UP TO GREYTOWN TAXI RANK DROP OFF AND PICK UP AND RETURN USING THE SAME ROUTE.

		transport			~ A 7ETTE
23		Department:			
		Transport			GKZNG47-2023-FEB
	ANNUAL SALE	Province of KwaZulu-Natal		F	REGION: ALL
1)	Application Nun	nber: APP0150995	2)	Gazette Number: L	GKZNG47-2023-FEB
	Applicant: BM S ID NO. 68090704		4)	Applicant Address P.O BOX 2011	:
		MEROY TAXI ASSOCIATION		POMEROY 3020	
	Existing Licence ID NO. NOT APP	Holder: NOT APPLICABLE	6)	Existing Licence H NOT APPLICABLE	lolder Address:
7)	Type of applicat	ion: NEW OPERATING LICENCE	8)	Operating Licence	Number: NOTAVAILABLE
	Vehicle Type: M		10)	1 X 15 (SEATED) +	0 (STANDING)
11) 12.1	Region: UMZINY	ATHI			20:
	TO WILSON STR LANDMAN STRE HATTINGSPRUIT FROM NEWCAS' R103 TO VILLER M2, FROM M2 OI ANDERSON STR COMMISSIONER STREET TURN L RETURN. POMEL ALTERNATIVE 2 TO WILSON STR LANDMAN STRE HATTINGSPRUIT BYPASS, FROM STREET, FROM. TO STANDERTC STREET, FROM	FROM: POMEROY TAXI RANK (SHEPSTONE 5 EET, DUNDEE, FROM WILSON ST TURN LEFT F(R68), FROM KARL LANDMAN STREET FOI FOLLOW R621 TO DANNHAUSER, FROM DAN ILE TURN LEFT ONTO R34 (MEMEL), FOLLOW S, FROM VILLERS TURN RIGHT ONTO N3, FO FF- RAMP ONTO SIEMERT ROAD (M31), FROM IEET, FROM ANDERSON STREET TO NUGGET STREET TURN RIGHT INTO RISSIK STREET ( EFT INTO WANDERERS, FROM WANDERERS ROY TO JOHANNESBURG. FROM POMEROY TAXI RANK (SHEPSTONE S EET, DUNDEE, FROM WILSON STREET TURN ET (R68), FROM KARL LANDMAN STREET TURN ET (R68), FROM KARL LANDMAN STREET TOR FOLLOW R621 TO DANNHAUSER, FROM DAN NEWCASTLE BYPASS FOLLOW N11 TO VOLK JOUBERT STREET TURN RIGHT INTO DAN PIE N (BOTHA STREET, FROM BOTHA STREET T NO (SIEMERT BOAD (M31), FROM SIEMERT BOAD ON SIEMERT BOAD (M31), FROM SIEMERT BOAD	INTO VICTORIA STREE LLOW R68, FROM R68 NNHAUSER FOLLOW F / R34 TO MEMEL, FOLL SIMERT ROAD (M31) STREET, FROM NUGG M9), FROM RISSIK STI TURN LEFT INTO NOC STREET) TURN RIGHT LEFT INTO VICTORIA LOW R68, FROM R68 NNHAUSER FOLLOW F SRUS (LAINGSNEK ST SNAAR STREET (R543) URN LEFT INTO LOME DLLOW R23 PAS GRED DLLOW R23 PAS GRED	ET (R68), FROM VICTOF TURN RIGHT INTO R62: IS21 TO N11 TURN RIGH .OW R34 TO VREDE, FO URG, FOLLOW INTO END STR 3ET STREET TURN LEF REET (M9) TURN RIGHT RD STREET JOHANNES INTO R33 POMEROY, FO STREET (R68), FROM VI URN RIGHT INTO R621 IS21 TO N11, TURN RIGH REET), FROM DAINGSNE , FROM DAN PIENAAR S SAARD STREET, FROM L 'LINGSTAD, FOLLOW R2 V N3 TO JOHANNESBUF	IA STREET TURN RIGHT INTO KARL I, FOLLOW R621 TO HATTINGSPRUIT, FROM T ONTO N11 FOLLOW N11 TO NEWCASTLE, LLOW R34 TO COMELIA (R103), FOLLOW DHANNESBURG, FROM N3 TURN LEFT ONTO EET, FROM END STREET OFF RAMP ONTO INTO DEVILLERS STREET, FROM DEVILLERS SBURG RAILWAY STATION TAXI RANK. DULOW R33 TO HELPMEKAAR, FOLLOW R33 CTORIA STREET TURN RIGHT INTO KARL FOLLOW R621 TO HATTINGSPRUIT, FROM IT N11, FOLLOW N11TO NEWCASTLE ES STREET TURN RIGHT ONTO R23 FOLLOW R23 OMBAARD STREET TURN LEFT INTO KROG 3 PASS BALFOUR, FOLLOW R23 TO
12.2		O SIEMERT ROAD (M31), FROM SIEMERT ROA 0053078 - POMEROY TO TUGELA FERRY.	AD (M31) FOLLOW INT	O END STREET	
		Y TAXI (SHEPSTONE STREET) TURN LEFT ON	TO R33 FOLLOW R33	TO TUGELA FERRY TAX	I RANK OFF- LOAD & LOAD AND RETURN
12.3	2001BC2207BP1	0053084 - POMEROY TO DUNDEE			
	DUNDEE, FROM	Y TAXI RANK (SHEPSTONE STREET) TURN LE WILSON STREET (R68) TURN RIGHT INTO VIC D AND RETURN.			
12.4	LOAD AND LOAD	IS115122 - FROM POMEROY TAXI RANK (SHEF ), ENTANYEZULU OFF LOAD AND LOAD, STRA IDIMBI OFF LOAD AND LOAD AND RETURN US	AIGHT TO MACHIJANE	ROAD OFF LOAD AND L	
12.5	PASS MOZANE (	IS115153 - FROM POMEROY TAXI RANK TURN DFF LOAD AND LOAD, KWAMAYITHANQAZE O .OAD AND LOAD, STRAIGHT TO ELENGE OFF	FF LOAD AND LOAD, F	OLLOW HELPMEKAAR I	ROAD (P32) AND TURN LEFT P361 PASS
12.6	FROM POMERO	IS115184 - POMEROY TO EMTHALENI Y TAXI RANK TURN LEFT INTO R33, FOLLOW I S OFF LOAD AND LOAD, PASS EMTHALENI OF			
12.7	PICK AND DROP KWAMNYOVU PI	IS115215 - FROM POMEROY TAXI RANK TURN , FOLLOW P281 PASS KWASHANGASE PICK A CK AND DROP, PASS EZWENI, PASS KWANO JRN USING THE SAME ROUTE.	ND DROP, FOLLOW P	281 PASS GUNJANE OF	F LOAD AND LOAD, FOLLOW P281 PASS
12.8	FROM POMERO	IS115246 - POMEROY TO EMZENI Y TAXI RANK (SHEPSTONE STREET) TURN LE P281 TO KWASHANGASE PICK AND DROP, FC SING THE SAME ROUTE.			
12.9	PASS GWAMANI D1273 FOLLOW	IS115277 - FROM POMEROY TAXI RANK (SHEF DA PICK AND DROP, PASS MAKHANKANE PICI D1273 PASS EMBONGOLWENI PICK AND DRO K AND DROP, PASS KWATHUSINI UP TO KWA	K AND DROP, PASS M P, PASS ESKHALENI F	QAWENI PICK AND DRO PICK AND DROP PASS E	P, PASS CHWAKA THEN TURN LEFT INTO SDAKENI PICK AND DROP, PASS
12.10	GWAMANDA PIC	IS115308 - FROM POMEROY TAXI RANK (SHEF K AND DROP, PASS MAKHANKANE PICK AND PASS EMBONGOLWENI PICK AND DROP, PAS E ROUTE.	DROP, PASS MQAWE	NI PICK AND DROP, PAS	SS CHWAKA THEN TURN LEFT INTO D1273
12.11	KZPRERC2802371 - POMEROY TO EMAHLABA FROM POMEROY TAXI RANK (SHEPSTONE STREET) TURN LEFT INTO R33 FOLLOW R33 TO ROUD FOUR PICK AND DROP TURN LEFT INTO P365 GWAMANDA PICK AND DROP PASS MAKHANKANE THEN TURN LEFT P365 PASS NTILI PICK AND DROP PASS EHAWINI, EMNGENI, EMAZABELA, EMAHLABA PICK AND DROP AND RETURN BACK USING THE SAME ROUTE.				
12.12	FROM POMERO AND DROP, PAS PASS EMBONGO	20 - POMEROY TO OTHAME Y TAXI RANK (SHEPSTONE STREE) TURN LEF S MAKHANKANE PICK AND DROP, PASS MQA SUWENI PASS ESIKHALENI PICK AND DROP F AWELE PICK AND DROP UP TO OTHAME PICK	WENI PICK AND DROF OLLOW D1273 THEN T	P, PASS CHWAKA THEN URN RIGHT KWADUMA	TURN LEFT INTO D1273 FOLLOW D1273 PICK AND DROP PASS OSIZWENI PICK AND





12.13 KZPRERC2802469 - POMEROY TO GREYTOWN FROM GREYTOWN TAXI RANK (SHEPSTONE STREET) TURN LEFT INTO R33 FOLLOW R33 PASS TUGELA FERRY PASS KOPI, PASS KEATES DRIFT, PASS NGOME AND DROP OFF, FOLLOW R33 THEN TURN RIGHT INTO R74, FOLLOW R74 AND TURN LEFT INTO BELL STREET AND TURN LEFT INTO SARGEANT STREET UP TO GREYTOWN TAXI RANK DROP OFF AND PICK UP AND RETURN USING THE SAME ROUTE.

		<b>transport</b> Department: Transport Province of KwaZulu-Natal		GAZETTE LGKZNG47-2023-FEB REGION: ALL
1)	Application Num	<b>ber:</b> APP0151000	2)	Gazette Number: LGKZNG47-2023-FEB
3)	Applicant: MP M ID NO. 83021408 Association: OS		4)	Applicant Address: P.O BOX 76373 OSIZWENI 2952
5)	Existing Licence ID NO. NOT APP	Holder: NOT APPLICABLE LICABLE	6)	Existing Licence Holder Address: NOT APPLICABLE
7)	Type of applicat	ion: NEW OPERATING LICENCE	8)	Operating Licence Number: NOTAVAILABLE
9)	Vehicle Type: M	NIBUS	10)	1 X 15 (SEATED) + 0 (STANDING)
11)	Region: AMAJUE	3A		
12.1	2100F62100F500	047388 - BOB SHOPPING CENTRE TO NEWCASTLE (TI	ERMINUS STRE	ET TAXI RANK)
	INTO N11 ROAD,			ET, TURN RIGHT OSIZ 5 STREET, TURN LEFT INTO MR483, LEFT IEET, RIGHT INTO VOORTREKKER STREET, RIGHT INTO TERMINUS
12.2	2100F62100F500	047390 - KHUZANI TAXI RANK TO NEWCASTLE (TERM	INUS STREET	FAXI RANK) ALTERNATIVE
	FROM KHUZANI TAXI RANK IN OSIZWENI OSIZ 7 STREET, TURN RIGHT INTO OSIZ 8 STREET, TURN LEFT INTO OSIZ5 STREET, TURN RIGHT INTO OSIZ 2 STREET, TURN LEFT INTO P296 STREET, TURN LEFT INTO MR483, TURN LEFT INTO N11 ROAD, TURN RIGHT INTO ALLEN STREET, TURN LEFT INTO KIRKLAND STREET, RIGHT INTO VOORTREKKER STREET, RIGHT INTO TERMINUS STREET TAXI RANK NEWCASTLE AND RETURN.			
12.3	2100F62100F500	047414 - DICKS FARM (MR483) TO NEWCASTLE (TERN	INUS STREET	TAXI RANK)
	INTO HARDING S			LS STREET, TURN RIGHT INTO HARDWICK STREET, TURN LEFT RIGHT INTO VOORTREKKER STREET, RIGHT INTO TERMINUS
12.4	2202BS2100F500	047420 - OSIZWENI TOP RANK P209 TO NEWCASTLE	(TERMINUS ST	REET TAXI RANK)
		I TOP RANK P209, ONTO P296 STREET, TURN LEFT IN INTO VOORTREKKER STREET, RIGHT TO TERMINUS S		T INTO N11 ROAD, RIGHT INTO ALLEN STREET, INTO KIRKLAND ANK NEWCASTLE AND RETURN.

		transport Department: Transport Province of KwaZulu-Natal		GAZETTE LGKZNG47-2023-FEB REGION: ALL	
	Star				
<b>1</b>	Applicant: TA TS ID NO. 90050657		2) 4)	Gazette Number: LGKZNG47-2023-FEB Applicant Address: 24 VEZUBUHLE NEWCASTLE	
	Existing Licence ID NO. NOT APF	e Holder: NOT APPLICABLE LICABLE	6)	2940 Existing Licence Holder Address: NOT APPLICABLE	
7)	Type of applicat	ion: NEW OPERATING LICENCE	8)	Operating Licence Number: LGKZN0103000187	
1	Vehicle Type: M		3) 10)	1 X 13 (SEATED) + 0 (STANDING)	
	Region: AMAJU		,		
12.1	2100F521005B10	0047394 - NEWCASTLE TO NONGOMA			
		TLE TAXI RANK, LEFT KIRKLAND, RIGHT ALLEN STREE RANK AND RETURN.	ET, LEFT N11, F	RIGHT MR483, RIGHT R34 LEFT R33 ONTO R69 RIGHT INTO R618 TO	
12.2	2100F52100NE10	0047395 - NEWCASTLE TO EMPANGENI			
	FROM NEWCASTLE TAXI RANK TURN LEFT INTO KIRKLAND STREET, TURN RIGHT INTO ALLEN STREET, TURN LEFT INTO N11, TURN RIGHT INTO				
12.3	MR483, TURN RIGHT INTO R34, INTO THE TAXI RANK IN EMPANGENI AND RETURN. 2100F52100GN10047396 - NEWCASTLE TO NQUTHU				
	FROM NEWCAS		LEFT N11 RIG	HT MR483 RIGHT R34 ONTO NKANDE ROAD TO NQUTHU TAXI	
12.4	_	0047397 - NEWCASTLE TO DUMBE			
		TLE TAXI RANK, LEFT KIRKLAND RIGHT ALLEN LEFT N JRG AND RETURN.	111 LEFT MR48	3 RIGHT R34 LEFT R33 RIGHT DUMBE TAXI RANK IN	
12.5	2100F521004R10	0047398 - NEWCASTLE TO VRYHEID			
	FROM NEWCASTLE TAXI RANK, LEFT INTO KIRKLAND RIGHT ALLEN STREET LEFT MR483 RIGHT R34 LEFT R33 LEFT TO R33 VRYHEID TAXI RANK AND RETURN.				
12.6	2100F52100H310	0047399 - NEWCASTLE TO DURBAN			
		TLE TAXI RANK, LEFT KIRKLAND, RIGHT ALLEN STREE ENI ROAD DURBAN TAXI RANK AND RETURN.	ET, RIGHT N11,	LEFT N3, LEFT INTO ALICE STREET LEFT INTO ALBERT STREET	
12.7	2202BQ2207BP1	0189241 - NEWCASTLE TO DUNDEE			
			ET, RIGHT N11,	LEFT R621 LEFT R68 TO DUNDEE TAXI RANK AND RETURN	
12.8					
12.9	_	TLE TAXI RANK, LEFT KIRKLAND RIGHT ALLEN STREE )047402 - UTRECHT TO NEWCASTLE	T RIGHT N11 L	EFT R621 LEFT R68 TO DUNDEE TAXI RANK AND RETURN.	
		TAXI RANK INTO R34, INTO MR483, INTO N11, INTO A	LLEN STREET,	RIGHT INTO VOORTREKKER STREET TO TERMINAS STREET TAXI	
12.10	-	0047408 - OSIZWENI TAXI RANK TO UTRECHT TAXI RA	NK		
	FROM OSIZWEN	II TAXI RANK, RIGHT INTO MR483, LEFT R34, RIGHT TO	UTRECHT TA	XI RANK AND RETURN.	
12.11	2202BS2100F500	0047413 - OSIZWENI POST OFFICE TO NEWCASTLE (T	ERMINUS STRE	EET TAXI RANK)	
	STREET, TURN I		EFT INTO N11,	ET, TURN RIGHT INTO OB2 STREET, TURN LEFT INTO OSIZ1 TURN RIGHT INTO ALLEN STREET, LEFT INTO KIRKLAND STREET, E AND RETURN.	
12.12	2202BS2100F600	0047418 - OSIZWENI TOP RANK P209 TO KWA-MDAKAN	NE TAXI RANK		
		II TOP RANK P209 ROAD TO KWA-MDAKANE TAXI RAN	K AND RETURI	N.	
12.13		0047419 - OSIZWENI TO MADADENI			
12.14		II TOWNSHIP ALL UNITS TO MADADENI TOWNSHIP ALI 1047424 - MAKHANYA TAXI RANK OA75 TO NEWCASTL		-	
12.14	FROM MAKHAN <sup>V</sup> INTO ALBERT W	YA TAXI RANK IN OSIZWENI ALONG OA75, TURN RIGH	T INTO OSIZ3 S EET, LEFT INTO	STREET, TURN LEFT OSIZ1, TURN LEFT INTO MR483, TURN RIGHT HARDING STREET, RIGHT INTO ALLEN STREET, LEFT INTO	
12.15	2100F62100F500	047452 - MAKHANYA TAXI RANK TO NEWCASTLE (TEF	RMINUS STREE	T TAXI RANK)	
	FROM MAKHANYA TAXI RANK IN OSIZWENI ALONG OA75 STREET, TURN RIGHT INTO OA23 STREET, TURN RIGHT INTO OA1 STREET, TURN LEFT OSIZ3 STREET, TURN RIGHT INTO OB77 STREET, TURN RIGHT INTO OB2 STREET, TURN LEFT INTO OSIZ1 STREET, TURN LEFT INTO MA483, TURN RIGHT INTO ALBERT WESSELS STREET, TURN RIGHT INTO HARDWICK STREET, TURN LEFT INTO HARDING STREET, RIGHT INTO ALLEN STREET, LEFT INTO KIRKLAND STREET, RIGHT INTO VOORTREKKER STREET TO TERMINUS STREET TAXI RANK NEWCASTLE AND RETURN.				
12.16	2202BQ2206LS1	0189243 - NEWCASTLE TO DURBAN			
		HEN TURNS LEFT INTO ALICE STREET THEN TURNS L		O ALLEN STREET THEN TURNS RIGHT INTO N11 THEN TURNS ERT STREET THEN TURNS RIGHT INTO UMGENI ROAD DURBAN	



		<b>transport</b> Department: Transport Province of KwaZulu-Natal		GAZETTE LGKZNG47-2023-FEB REGION: ALL
1)	Application Nun	nber: APP0151004	2)	Gazette Number: LGKZNG47-2023-FEB
3)	Applicant: VS N ID NO. 57040652 Association: BE		4)	Applicant Address: P.O BOX 398 BERGVILLE 3350
5)	Existing Licence ID NO. NOT APF	e Holder: NOT APPLICABLE LICABLE	6)	Existing Licence Holder Address: NOT APPLICABLE
7)	Type of applicat	ion: NEW OPERATING LICENCE	8)	Operating Licence Number: NOTAVAILABLE
9)	Vehicle Type: M	INIBUS	10)	1 X 15 (SEATED) + 0 (STANDING)
11)	Region: UTHUK	ELA		
12.1	2203BJ2202ER00047603 - MOYENI TO BERGVILLE FROM MOYENI TAXI RANK, STRAIGHT WITH P288, TURN RIGHT TO KINGSWAY, TURN RIGHT TO TATHAM ROAD, TURN LEFT TO BERGVILLE TAXI RANK AND RETURN ON THE SAME ROUTE.			

		transport		GAZETTE	
Q.		Department:		LGKZNG47-2023-FEB	
R		Transport Province of KwaZulu-Natal		REGION: ALL	
1)	Application Num	<b>iber:</b> APP0151012	2)	Gazette Number: LGKZNG47-2023-FEB	
<b>,</b>	Applicant: M MV ID NO. 59011455 Association: ES		4)	Applicant Address: P.O BOX 793 ESTCOURT	
	Existing Licence ID NO. NOT APP	Holder: NOT APPLICABLE LICABLE	6)	3310 Existing Licence Holder Address: NOT APPLICABLE	
7)	Type of applicat	ion: NEW OPERATING LICENCE	8)	Operating Licence Number: NOTAVAILABLE	
9)	Vehicle Type: M	INIBUS	10)	1 X 15 (SEATED) + 0 (STANDING)	
11)	Region: UTHUK	ELA			
12.1	2202EK2202EN00	0050211 - WEMBEZI TO ESCOURT			
	Q. DEPO, FIVE R OFFLOADING TU	OOM, NKWEZELA, TURN LEFT TO LOCKSLOY, NEWLANDS, 1	LOADIN( ROAD, H	NND WEMBEZI RANK, INTO LONGHOMES, MAHHASHINI, KHWEZI, V. & AND OFFLOADING AND TURN INTO C SECTION LOADING AND ELLET ROAD, CONNOR STREET AND TURN LEFT INTO ALEXANDRA DRWARD ROUTE IN REVERSE.	
	ALTERNATIVE ROUTE				
		AMHLOPHE ROAD, INTO HARRY MILLER ROAD, SUBWAY RO REET INTO TAXI RANK. OFFLOADING, LOADING AND RETUR			
	SETTING DOWN	AND PICKING UP PASSENGERS:			
	2. NARROWTEX		STREET	INTO TAXI RANK.	
12.2	2202EN2202DR1	0050199 - HLATHIKHULU TO MOOI RIVER			
	FROM HLATHIKH ROUTE IN REVE		X. 0088 M	1001 RIVER TAXI RANK AND RETURN ALONG THE FORWARD	
12.3	2202EN2202EN00 PASSENGERS E		T WITHI	N THE PROVINCE KZN ONLY. NO PICKING OR SETTING DOWN OF	
12.4	FROM APPROVE			TO R103, INTO LORNE STREET, INTO HARDING STREET, INTO RN ALONG THE FORWARD ROUTE IN REVERSE (SUBJECT TO	
	ALTERNATIVE ROUTE. FROM APPROVED TAXI RANK IN FRERE, TURN RIGHT INTO R103, INTO LORNE STREET, INTO HARDING STREET, TURN INTO ALEXANDRA STREET INTO APPROVED TAXI RANK IN ALEXANDRA STREET AND RETURN ALONG FORWARD ROUTE IN REVERSE. SETTING DOWN AND PICKING UP PASSENGERS. 1. BACON FACTORY ROAD R103 INTO CONNOR STREET INTO ALEXANDRA STREET INTO TAXI RANK. 2. NARROWTEX INTO LOSKOP ROAD. 3. MASONITE INTO BROOMCLIFFE ROAD. 4. MASONITE INTO BANK ROAD.				
12.5	FROM APPROVE PROCEED ALON	G P29 OFFLOADING, PASS SHAYAMOYA, NEWLANDS, LOCK ID ROAD, CONNOR STREET, TURN LEFT TO ALEXANDRA ST	(SLOY, V	DADING TOWARDS ESCOURT PASS UMTSHEZI HIGH SCHOOL, VEMBEZI TOWNSHIP ALONG P29 INTO MARTIN ROAD, HELLET ITO TAXI RANK OFFLOAD AND LOAD AND RETURN ALONG	
	ALTERNATIVE R FROM P29 INTO	OUTE HARRY MILLER ROAD, ALBERT STREET, INTO PHILLIP STRE		) ALONG ALEXANDRA STREET, INTO TAXI RANK.	
12.6	FROM APPROVE	0050183 - ESTCOURT TO MABHALONINI D TAXI RANK IN MABHALONINI, INTO AND ALONG R103, INT LEXANDRA STREET, INTO ALEXANDRA STREET TAXI RANK		MOND ROAD, LEFT INTO ALBERT STREET, RIGHT INTO PHILLIP TURN ALONG THE FORWARD ROUTE IN REVERSE.	
12.7	FROM APPROVE	0050184 - ESIGODLWENI TO ESTCOURT D TAXI RANK IN ESIGODLWENI, INTO R17, INTO AND ALONG LEXANDRA TAXI RANK AND RETURN ALONG FORWARD RO		NTO LORNE STREET, INTO HARDING STREET, INTO ALEXANDRA REVERSE.	

		transport		~ A 7FTTF
246		transport Department:		GAZETTE
1		Transport		LGKZNG47-2023-FEB
	Statement State	Province of KwaZulu-Natal		REGION: ALL
12.8	2202EN2202EN	00050198 - HLATHIKHULU TO ESCOURT		
	POLICE STATIO	N, TURN TO P29 LOADING ALONG THE RC	26, INTO P391, ALONG D1240, PROCEED ALON DUTE UP DUTCH GOODHOME, OFFLOADING ON NTO ALEXANDRA STREET INTO TAXI RANK ESC	G P28-9 VIA NHLALAKAHLE NTABAMHLOPHE NLY ALONG P29 INTO MARTIN ROAD, HELLET COURT AND RETURN ALONG FORWARD ROUTE
		ED TAXI RANK IN HLATHIKHULU P170, INT REET RANK ESCOURT, DIRECT AND RET	O R103, INTO DRUMMOND ROAD, INTO ALBER URN .	T STREET INTO HARDING STREET, INTO
		ED TAXI RANK IN HLATHIKHULU P171 INTO NDRA STREET INTO TAXI RANK ESCOURT	D R103, INTO P29, HARRY MILLER ROAD, SUBW AND RETURN.	VAY ROAD, ALBERT STREET, PHILLIP STREET,
	FROM APPROV		JOIN P379, PASSING KWADLAMINI, KWANDAB, TREET, ALEXANDRA STREET, INTO TAXI RANK	
	SETTING DOWN	N AND PICKING UP PASSENGERS:		
	2. NARROWTEX 3. MASONITE IN	( INTO LOSKOP ROAD; ITO BROOMCLIFFE ROAD; ITO BANK ROAD; AND	NTO ALEXANDRA STREET INTO TAXI RANK.	
12.9	2202EN2202EN	00050200 - ESCOURT TO HOSPITAL.		
			REET, LEFT INTO ALBERT STREET, RIGHT INTO 103, INTO LORNE STREET, INTO HARDING STR	O DRUMMOND ROAD, INTO LORNE STREET EET, INTO ALEXANDRA STREET INTO THE TAXI
	OR			
		RANK INTO ALEXANDRA STREET, LEFT IN JTE IN REVERSE.	NTO HARDING STREET, INTO THE R103 AND PF	ROCEED TO COLITA AND RETURN ALONG THE
12.10	2202EN2202EN	00050201 - ESCOURT HOSTEL TO ESCOUF	RT	
	DRUMMOND RC		RIGHT INTO HARDING STREET, LEFT INTO ALB 33, LEFT INTO KEMPS ROAD AND PROCEED TO	ERT STREET, INTO EXTENSION ROAD, INTO THE HOSTEL TAXI RANK AND RETURN ALONG
12.11	FROM APPROV NTABAMHLOPH	IE ROAD, OFFLOADING ONLY, PASS SHAY	LOADING AND OFFLOADING INTO EMTSHEZI AMOYA, NEWLANDS, LOCKSLOY AND WEMBEZ LEXANDRA STREET INTO TAXI RANK AND RET	ZI, INTO MARTIN ROAD, HELLET ROAD,
		) HARRY MILLER ROAD, SUBWAY ROAD, A OADING AND RETURN.	LBERT STREET, PHILLIP STREET, ALONG ALE	XANDRA STREET INTO TAXI RANK
		) HARRY MILLER ROAD, SUBWAY ROAD, A OADING AND RETURN.	LBERT STREET, PHILLIP STREET, ALONG ALE	XANDRA STREET INTO TAXI RANK
12.12	FROM MHUBHE AND TURN RIGH TURN LEFT INT FROM MHUBHE	HT INTO P29 NTABAMHLOPHE ROAD, OFF O ALEXANDRA STREET INTO TAXI RANK A NI ALONG P17, DALTON, LOADING AND O	OFFLOADING ALONG THE WAY. PASS GREYST LOADING, INTO MARTIN ROAD, HELLET ROAD, ND RETURN ALONG THE FORWARD ROUTE IN FFLOADING ALONG THE WAY, PASS GREYSTO REET, AND TURN LEFT INTO ALEXANDRA STRE	RICHMOND ROAD, CONNOR STREET, AND N REVERSE. NE, BLUE HAZE, INTO P29 NTABAMHLOPHE
		) HARRY MILLER ROAD, RIGHT INTO SUBV THE TAXI RANK AND RETURN.	VAY ROAD, RIGHT INTO ALBERT STREET, LEFT	FINTO PHILLIP STREET, INTO ALEXANDRA
	FROM P29. INTO AND RETURN.	O HARY MILLER ROAD, INTO SUBWAY ROA	AD, INTO ALBERT STREET INTO PHILLIPS STRE	ET INTO ALEXANDRA STREET INTO TAXI RANK
12.13	2202EN2202EN	00050205 - MDWEBU TO ESCOURT		
	LOCHSLOY, WE		NG D1382, LEFT INTO P29, PASS EMTSHEZI HI D, RICHMOND ROAD, CONNOR STREET, LEFT	
12.14	2202EN2202EN	00050206 - PHAPHAKHULU TO ESCOURT		
	LOADING AND (	OFFLOADING AND TURN RIGHT INTO R74,	AGITTARIUS AVENUE, PHAPHAKHULU INTO R7 INTO R103, INTO LORNE STREET, INTO HARDI G, LOADING AND RETURN ALONG THE FORWAF	

		<b>transport</b> Department: Transport Province of KwaZulu-Natal	GAZETTE LGKZNG47-2023-FEB REGION: ALL
12.15	FROM APPROVE LOADING AND C INTO MARTIN RO	FFLOADING, PASS SHAYAMOYA, NEWLAN	OSHI, INTO SHAYAMOYA A, INTO SHAYAMOYA B , RIGHT INTO P29, NTABAMHLOPHE ROAD, DS, LOCHSLOY, WEMBEZI, OFFLOADING ONLY, ), CONNOR STREET, INTO ALEXANDRA STREET INTO THE TAXI RANK. OFFLOADING, IEVERSE.
	ALTERNATIVE R FROM P29 INTO	HARRY MILLER ROAD, SUBWAY ROAD, ALI	BERT STREET, ALONG ALEXANDRA STREET INTO THE TAXI RANK AND
		THE FORWARD ROUTE IN REVERSE.	
	1.BACON FACTO STREET INTO T 2.NARROWTEX I	DRY ROAD R103 INTO CONNOR STREET INT 'AXI RANK. NTO LOSKOP ROAD. 'O BROOMCLIFFE ROAD. O BANK ROAD.	O ALEXANDRA
12.16	FROM APPROVE SCHOOL, INTO HELLET ROAD, F	P29, NTABAMHLOPHE ROAD, OFFLOADING	, MHLUNGWINI SCHOOL, A 1416, LOADING AND OFFLOADING INTO EMTSHEZI HIGH ONLY PASS SHAYAMOYA, NEWLANDS, LOCKSLOY, WEMBEZI INTO A MARTIN ROAD, URN LEFT INTO ALEXANDRA STREET INTO THE TAXI RANK, OFFLOADING AND LOADING
	ALTERNATIVE FROM P29 INTO AND RETURN.	HARRY MILLER ROAD, SUBWAY ROAD, ALI	BERT STREET ALONG ALEXANDRA STREET, INTO THE TAXI RANK, OFFLOADING, LOADING
12.17	2202EN2202EN0	0050210 - SOBABILI TO ESCOURT	
	EMTSHEZI HIGH	SCHOOL, SHAYAMOYA, NEWLANDS, LOCH	G D1241, LEFT INTO P29 NTABAMHLOPHE ROAD LOADING AND OFFLOADING. PASS SLOY, WEMBEZI INTO MARTIN ROAD, HELLET TO ALEXANDRA STREET INTO THE TAXI RANK AND RETURN ALONG THE FORWARD ROUTE
	ALTRERANTIVE	ROUTE	
	FROM P29 INTO RETURN.	HARRY MILLER ROAD, SUBWAY ROAD, ALI	BERT STREET, PHILLIP STREET ALONG ALEXANDRA STREET INTO THE TAXI RANK AND
	SETTING DOWN	AND PICKING UP PASSENGERS:	
	STREET INTO 1 2.NARROWTEX I	NTO LOSKOP ROAD. O BROOMCLIFFE ROAD. O BANK ROAD.	O ALEXANDRA
12.18	FROM APPROVE WAY. UP TO WE		D TURN LEFT INTO P29 NTABAMHLOPHE ROAD LOADING AND OFFLOADING ALONG THE N ROAD, HELLET ROAD, RICHMOND ROAD, CONNOR STREET ,TURN INTO ALEXANDRA ARD ROUTE IN REVERSE.
12.19	FROM APPROVE STREET, LEFT IN ROAD, PROCEEI REVERSE ROUT ALTERNATIVE B FROM KHWEZI U STRAIGHT TILL I	NTO ALBERT STREET DROP/PICK ALONG LI D STRAIGHT THEN RIGHT UNNAMED ROAD ES TO ESTCOURT TAXI RANK. ACKWARD ROUTE: INNMAED ROADS WITH PASSENGERS INT(	GERS TURN RIGHT INTO ALEXANDRA STREET CROSSING ROBOTS TURN RIGHT PATERSON FFT LORNE STREET CROSSING THE BRIDGE DROP/PICK PROCEED, TURN LEFT KEMPS TO KHWEZI DROPPING OFF PASSENGERS AND PICKING UP PASSENGERS ALONG ROAD IN D LEFT KEMPS ROAD, TURN RIGHT R103 CROSSING THE BRIDGE BECOMES LORNE STREET IGHT PHILIP STREET THEN RIGHT INTO APPROVED TAXI RANK IN ESTCOURT

		transport		GAZETTE	
		Department:		LGKZNG47-2023-FEB	
<		Transport Province of KwaZulu-Natal		REGION: ALL	
1)	Application Num	<b>iber:</b> APP0151013	2)	Gazette Number: LGKZNG47-2023-FEB	
- /	Applicant: H ND ID NO. 71092256 Association: ES		4)	Applicant Address: P.O BOX 1322 ESTCOURT 3310	
	Existing Licence ID NO. NOT APP	• Holder: NOT APPLICABLE LICABLE	6)	Existing Licence Holder Address: NOT APPLICABLE	
7)	Type of applicat	ion: NEW OPERATING LICENCE	8)	Operating Licence Number: NOTAVAILABLE	
	Vehicle Type: M Region: UTHUK		10)	1 X 15 (SEATED) + 0 (STANDING)	
12.1		0050211 - WEMBEZI TO ESCOURT			
	FROM APPROVE Q. DEPO, FIVE R OFFLOADING TU	D TAXI RANK IN WEMBEZI TO APPROVED TAXI RANK IN ES OOM, NKWEZELA, TURN LEFT TO LOCKSLOY, NEWLANDS,	LOADIN( ROAD, H	AND WEMBEZI RANK, INTO LONGHOMES, MAHHASHINI, KHWEZI, V. 3 AND OFFLOADING AND TURN INTO C SECTION LOADING AND ELLET ROAD, CONNOR STREET AND TURN LEFT INTO ALEXANDRA WWARD ROUTE IN REVERSE.	
	ALTERNATIVE R	OUTE			
		AMHLOPHE ROAD, INTO HARRY MILLER ROAD, SUBWAY RO REET INTO TAXI RANK. OFFLOADING, LOADING AND RETUR			
	SETTING DOWN	AND PICKING UP PASSENGERS:			
	2. NARROWTEX		STREET	INTO TAXI RANK.	
12.2	2202EN2202DR1	0050199 - HLATHIKHULU TO MOOI RIVER			
	ROUTE IN REVE	RSE.		1001 RIVER TAXI RANK AND RETURN ALONG THE FORWARD	
12.3	PASSENGERS E	N ROUTE.	T WITHI	I THE PROVINCE KZN ONLY. NO PICKING OR SETTING DOWN OF	
12.4	FROM APPROVE			TO R103, INTO LORNE STREET, INTO HARDING STREET, INTO RN ALONG THE FORWARD ROUTE IN REVERSE (SUBJECT TO	
	ALTERNATIVE ROUTE. FROM APPROVED TAXI RANK IN FRERE, TURN RIGHT INTO R103, INTO LORNE STREET, INTO HARDING STREET, TURN INTO ALEXANDRA STREET INTO APPROVED TAXI RANK IN ALEXANDRA STREET AND RETURN ALONG FORWARD ROUTE IN REVERSE. SETTING DOWN AND PICKING UP PASSENGERS. 1. BACON FACTORY ROAD R103 INTO CONNOR STREET INTO ALEXANDRA STREET INTO TAXI RANK. 2. NARROWTEX INTO LOSKOP ROAD. 3. MASONITE INTO BROOMCLIFFE ROAD. 4. MASONITE INTO BANK ROAD. 5. MOSOLIC INTO BANK ROAD.				
12.5	2202EN2202EN00050182 - DUTCH GOODHOME - ESTCOURT FROM APPROVED TAXI RANK IN D1246, DUTCH GOODHOME TURN RIGHT TO P29 LOADING TOWARDS ESCOURT PASS UMTSHEZI HIGH SCHOOL, PROCEED ALONG P29 OFFLOADING, PASS SHAYAMOYA, NEWLANDS, LOCKSLOY, WEMBEZI TOWNSHIP ALONG P29 INTO MARTIN ROAD, HELLET ROAD, RICHMOND ROAD, CONNOR STREET, TURN LEFT TO ALEXANDRA STREET INTO TAXI RANK OFFLOAD AND LOAD AND RETURN ALONG FORWARD ROUTE IN REVERSE.				
	ALTERNATIVE R FROM P29 INTO	OUTE HARRY MILLER ROAD, ALBERT STREET, INTO PHILLIP STRI	EET ANI	) ALONG ALEXANDRA STREET, INTO TAXI RANK.	
12.6	FROM APPROVE STREET, INTO A	LEXANDRA STREET, INTO ALEXANDRA STREET TAXI RÁNK		MOND ROAD, LEFT INTO ALBERT STREET, RIGHT INTO PHILLIP TURN ALONG THE FORWARD ROUTE IN REVERSE.	
12.7	2202EN2202EN20050184 - ESIGODLWENI TO ESTCOURT FROM APPROVED TAXI RANK IN ESIGODLWENI, INTO R17, INTO AND ALONG R103, INTO LORNE STREET, INTO HARDING STREET, INTO ALEXANDRA STREET, INTO ALEXANDRA TAXI RANK AND RETURN ALONG FORWARD ROUTE IN REVERSE.				

		<b>transport</b> Department: Transport	GAZETTE LGKZNG47-2023-FEB
	AND SHOWE	Province of KwaZulu-Natal	REGION: ALL
12.8	2202EN2202EN	00050198 - HLATHIKHULU TO ESCOURT	
	POLICE STATIC	ON, TURN TO P29 LOADING ALONG THE ROUTE	TO P391, ALONG D1240, PROCEED ALONG P28-9 VIA NHLALAKAHLE NTABAMHLOPHE UP DUTCH GOODHOME, OFFLOADING ONLY ALONG P29 INTO MARTIN ROAD, HELLET ILEXANDRA STREET INTO TAXI RANK ESCOURT AND RETURN ALONG FORWARD ROUTE
		/ED TAXI RANK IN HLATHIKHULU P170, INTO R1( TREET RANK ESCOURT, DIRECT AND RETURN .	03, INTO DRUMMOND ROAD, INTO ALBERT STREET INTO HARDING STREET, INTO
	FROM APPROV	/ED TAXI RANK IN HLATHIKHULU P171 INTO R10 NDRA STREET INTO TAXI RANK ESCOURT AND	3, INTO P29, HARRY MILLER ROAD, SUBWAY ROAD, ALBERT STREET, PHILLIP STREET, RETURN.
	FROM APPROV		P379, PASSING KWADLAMINI, KWANDABA, JOIN P29, PROCEED TO HARRY MILLER T, ALEXANDRA STREET, INTO TAXI RANK ESCOURT. OFFLOADING, LOADING AND
	SETTING DOW	N AND PICKING UP PASSENGERS:	
	2. NARROWTE 3. MASONITE I	TORY ROAD R103 INTO CONNOR STREET INTO X INTO LOSKOP ROAD; VTO BROOMCLIFFE ROAD; NTO BANK ROAD; AND D BANK ROAD.	ALEXANDRA STREET INTO TAXI RANK.
12.9	2202EN2202EN	00050200 - ESCOURT TO HOSPITAL.	
			, LEFT INTO ALBERT STREET, RIGHT INTO DRUMMOND ROAD, INTO LORNE STREET NTO LORNE STREET, INTO HARDING STREET, INTO ALEXANDRA STREET INTO THE TAXI
	OR		
		I RANK INTO ALEXANDRA STREET, LEFT INTO H UTE IN REVERSE.	ARDING STREET, INTO THE R103 AND PROCEED TO COLITA AND RETURN ALONG THE
12.10	2202EN2202EN	00050201 - ESCOURT HOSTEL TO ESCOURT	
	DRUMMOND R		T INTO HARDING STREET, LEFT INTO ALBERT STREET, INTO EXTENSION ROAD, INTO FT INTO KEMPS ROAD AND PROCEED TO THE HOSTEL TAXI RANK AND RETURN ALONG
12.11	FROM APPROV	HE ROAD, OFFLOADING ONLY, PASS SHAYAMO	DING AND OFFLOADING INTO EMTSHEZI HIGH SCHOOL AND TURN RIGHT INTO P29 YA, NEWLANDS, LOCKSLOY AND WEMBEZI, INTO MARTIN ROAD, HELLET ROAD, NDRA STREET INTO TAXI RANK AND RETURN THE FORWARD ROUTE IN REVERSE.
		D HARRY MILLER ROAD, SUBWAY ROAD, ALBEF LOADING AND RETURN.	RT STREET, PHILLIP STREET, ALONG ALEXANDRA STREET INTO TAXI RANK
		D HARRY MILLER ROAD, SUBWAY ROAD, ALBEF LOADING AND RETURN.	RT STREET, PHILLIP STREET, ALONG ALEXANDRA STREET INTO TAXI RANK
12.12	FROM MHUBHE AND TURN RIG TURN LEFT INT FROM MHUBHE	HT INTO P29 NTABAMHLOPHE ROAD, OFFLOAD TO ALEXANDRA STREET INTO TAXI RANK AND F ENI ALONG P17, DALTON, LOADING AND OFFLO	DADING ALONG THE WAY. PASS GREYSTONE, HILTON FARM, WEMBEZI OFFLOADING ING, INTO MARTIN ROAD, HELLET ROAD, RICHMOND ROAD, CONNOR STREET, AND IETURN ALONG THE FORWARD ROUTE IN REVERSE. ADING ALONG THE WAY, PASS GREYSTONE, BLUE HAZE, INTO P29 NTABAMHLOPHE AND TURN LEFT INTO ALEXANDRA STREET, INTO TAXI RANK, OFFLOADING, LOADING
		D HARRY MILLER ROAD, RIGHT INTO SUBWAY F THE TAXI RANK AND RETURN.	ROAD, RIGHT INTO ALBERT STREET, LEFT INTO PHILLIP STREET, INTO ALEXANDRA
	FROM P29. INT AND RETURN.	O HARY MILLER ROAD, INTO SUBWAY ROAD, IN	TO ALBERT STREET INTO PHILLIPS STREET INTO ALEXANDRA STREET INTO TAXI RANK
12.13		00050205 - MDWEBU TO ESCOURT	
	LOCHSLOY, WI		1382, LEFT INTO P29, PASS EMTSHEZI HIGH SCHOOL, SHAYAMOYA, NEWLANDS, CHMOND ROAD, CONNOR STREET, LEFT INTO ALEXANDRA STREET, INTO TAXI RANK
12.14	2202EN2202EN	00050206 - PHAPHAKHULU TO ESCOURT	
	LOADING AND	OFFLOADING AND TURN RIGHT INTO R74, INTO	ARIUS AVENUE, PHAPHAKHULU INTO R74, WEENEN ROAD AND LEFT TO ESIGODLWENI, R103, INTO LORNE STREET, INTO HARDING STREET AND TURN RIGHT INTO IDING AND RETURN ALONG THE FORWARD ROUTE IN REVERSE.

		<b>transport</b> Department: Transport Province of KwaZulu-Natal		GAZETTE LGKZNG47-2023-FEB REGION: ALL
12.15	FROM APPROVE LOADING AND C INTO MARTIN RO	OFFLOADING, PASS SHAYAMOYA, NEWL	ANDS, LOCHSLOY, WEMBEZI, OFFLOADING ON DAD, CONNOR STREET, INTO ALEXANDRA STR	
			ALBERT STREET, ALONG ALEXANDRA STREET	INTO THE TAXI RANK AND
	1.BACON FACTO STREET INTO 1 2.NARROWTEX	INTO LOSKOP ROAD. TO BROOMCLIFFE ROAD. TO BANK ROAD.	NTO ALEXANDRA	
12.16	FROM APPROVE SCHOOL, INTO HELLET ROAD, F	P29, NTABAMHLOPHE ROAD, OFFLOADIN	BA, MHLUNGWINI SCHOOL, A 1416, LOADING A NG ONLY PASS SHAYAMOYA, NEWLANDS, LOC D TURN LEFT INTO ALEXANDRA STREET INTO 1 E.	KSLOY, WEMBEZI INTO A MARTIN ROAD,
	ALTERNATIVE FROM P29 INTO AND RETURN.	HARRY MILLER ROAD, SUBWAY ROAD, A	ALBERT STREET ALONG ALEXANDRA STREET,	INTO THE TAXI RANK, OFFLOADING, LOADING
12.17	FROM APPROVE EMTSHEZI HIGH	I SCHOOL, SHAYAMOYA, NEWLANDS, LO	ONG D1241, LEFT INTO P29 NTABAMHLOPHE R CHSLOY, WEMBEZI INTO MARTIN ROAD, HELLE INTO ALEXANDRA STREET INTO THE TAXI RAM	
	ALTRERANTIVE FROM P29 INTO RETURN.		ALBERT STREET, PHILLIP STREET ALONG ALEX	(ANDRA STREET INTO THE TAXI RANK AND
	1.BACON FACTO STREET INTO 1 2.NARROWTEX	INTO LOSKOP ROAD. TO BROOMCLIFFE ROAD. TO BANK ROAD.	NTO ALEXANDRA	
12.18	FROM APPROVE WAY. UP TO WE		AND TURN LEFT INTO P29 NTABAMHLOPHE RC RTIN ROAD, HELLET ROAD, RICHMOND ROAD, WARD ROUTE IN REVERSE.	
12.19	FROM APPROVE STREET, LEFT II ROAD, PROCEE REVERSE ROUT ALTERNATIVE B FROM KHWEZI U STRAIGHT TILL	NTO ALBERT STREET DROP/PICK ALONG D STRAIGHT THEN RIGHT UNNAMED RO. 'ES TO ESTCOURT TAXI RANK. 'ACKWARD ROUTE: JNNMAED ROADS WITH PASSENGERS IN	& LEFT LORNE STREET CROSSING THE BRIDGE AD TO KHWEZI DROPPING OFF PASSENGERS /	AND PICKING UP PASSENGERS ALONG ROAD IN

		transport		GAZETTE	
2		Department:			
		Transport		REGION: ALL	
	MARKANE SAUK	Province of KwaZulu-Natal		HEGION. ALL	
	••	nber: APP0151014	2)	Gazette Number: LGKZNG47-2023-FEB	
	Applicant: M MC ID NO. 49071655		4)	Applicant Address: P.O BOX 298	
	Association: ES	TCOURT DISTRICT TAXI ASSOCIATION		ESTCOURT 3310	
	Existing Licence ID NO. NOT APF	e Holder: NOT APPLICABLE PLICABLE	6)	Existing Licence Holder Address: NOT APPLICABLE	
7)	Type of applicat	ion: NEW OPERATING LICENCE	8)	Operating Licence Number: NOTAVAILABLE	
	Vehicle Type: M		10)	1 X 15 (SEATED) + 0 (STANDING)	
,	Region: UTHUK				
12.1					
	FROM APPROVED TAXI RANK IN WEMBEZI TO APPROVED TAXI RANK IN ESCOURT AND WEMBEZI RANK, INTO LONGHOMES, MAHHASHINI, KHWEZI, V. Q. DEPO, FIVE ROOM, NKWEZELA, TURN LEFT TO LOCKSLOY, NEWLANDS, LOADING AND OFFLOADING AND TURN INTO C SECTION LOADING AND OFFLOADING TURN RIGHT INTO P29 NTABAMHLOPHE ROAD INTO MARTIN ROAD, HELLET ROAD, CONNOR STREET AND TURN LEFT INTO ALEXANDRA STREET INTO TAXI RANK, OFFLOADING AND LOADING AND RETURN ALONG THE FORWARD ROUTE IN REVERSE.				
	ALTERNATIVE R	OUTE			
	FROM P29 NTABAMHLOPHE ROAD, INTO HARRY MILLER ROAD, SUBWAY ROAD, ALBERT STREET, PHILLIP STREET, AND TURN RIGHT INTO ALEXANDRA STREET INTO TAXI RANK. OFFLOADING, LOADING AND RETURN THE FORWARD ROUTE IN REVERSE.				
	SETTING DOWN AND PICKING UP PASSENGERS:				
	2. NARROWTEX		STREET	INTO TAXI RANK.	
12.2	2202EN2202DR1	0050199 - HLATHIKHULU TO MOOI RIVER			
	ROUTE IN REVE	RSE.	X. 0088 I	MOOI RIVER TAXI RANK AND RETURN ALONG THE FORWARD	
12.3	FROM APPROVE PROCEED ALON	IG P29 OFFLOADING, PASS SHAYAMOYA, NEWLANDS, LOC ND ROAD, CONNOR STREET, TURN LEFT TO ALEXANDRA S	KSLOY, V	DADING TOWARDS ESCOURT PASS UMTSHEZI HIGH SCHOOL, WEMBEZI TOWNSHIP ALONG P29 INTO MARTIN ROAD, HELLET NTO TAXI RANK OFFLOAD AND LOAD AND RETURN ALONG	
	_	HARRY MILLER ROAD, ALBERT STREET, INTO PHILLIP STR	EET ANI	D ALONG ALEXANDRA STREET, INTO TAXI RANK.	
12.4	FROM APPROVE STREET, INTO A	LEXANDRA STREET, INTO ALEXANDRA STREET TAXI RANK		IMOND ROAD, LEFT INTO ALBERT STREET, RIGHT INTO PHILLIP TURN ALONG THE FORWARD ROUTE IN REVERSE.	
12.5	FROM APPROVE	0050184 - ESIGODLWENI TO ESTCOURT ED TAXI RANK IN ESIGODLWENI, INTO R17, INTO AND ALON LEXANDRA TAXI RANK AND RETURN ALONG FORWARD RC		INTO LORNE STREET, INTO HARDING STREET, INTO ALEXANDRA REVERSE.	
12.6	2202EN2202EN0	0050197 - GCINUSIZI TO ESCOURT			
	SCHOOL, PROC			AND OFFLOADING TOWARDS ESCOURT PASS MTSHEZI HIGH NNOR STREET, LEFT INTO ALEXANDRA STREET, INTO TAXI RANK	
	ALTERNATIVE R	OUTE.			
		INTO HARRY MILLER ROAD, RIGHT INTO SUBWAY ROAD, F ANK AND RETURN ALONG FORWARD ROTE IN REVERSE.	RIGHT IN	TO ALBERT STREET, LEFT INTO PHILLIP STREET INTO ALEXANDRA	
	SETTING DOWN	AND PICKING UP PASSENGERS:			
	2. NARROWTEX	ORY ROAD R103 INTO CONNOR STREET INTO ALEXANDRA INTO LOSKOP ROAD; TO BROOMCLIFFE ROAD; BANK ROAD.	STREET	INTO TAXI RANK.	

		<b>transport</b> Department: Transport Province of KwaZulu-Natal		GAZETTE LGKZNG47-2023-FEB REGION: ALL
107				
12.7	FROM APPROVE POLICE STATIO	N, TURN TO P29 LOADING ALONG THE F	326, INTO P391, ALONG D1240, PROCEED ALON ROUTE UP DUTCH GOODHOME, OFFLOADING ON INTO ALEXANDRA STREET INTO TAXI RANK ESC	ILY ALONG P29 INTO MARTIN ROAD, HELLET
	FROM APPROVE	ED TAXI RANK IN HLATHIKHULU P170, IN REET RANK ESCOURT, DIRECT AND RE	ITO R103, INTO DRUMMOND ROAD, INTO ALBER <sup>*</sup> TURN .	T STREET INTO HARDING STREET, INTO
	FROM APPROVE	ED TAXI RANK IN HLATHIKHULU P171 IN IDRA STREET INTO TAXI RANK ESCOUR	TO R103, INTO P29, HARRY MILLER ROAD, SUBW T AND RETURN.	AY ROAD, ALBERT STREET, PHILLIP STREET,
	FROM APPROVE		28 JOIN P379, PASSING KWADLAMINI, KWANDAB/ STREET, ALEXANDRA STREET, INTO TAXI RANK	
	SETTING DOWN	AND PICKING UP PASSENGERS:		
	2. NARROWTEX 3. MASONITE IN	INTO LOSKOP ROAD; TO BROOMCLIFFE ROAD; TO BANK ROAD; AND	Γ INTO ALEXANDRA STREET INTO TAXI RANK.	
12.8	2202EN2202EN0	00050201 - ESCOURT HOSTEL TO ESCOU	JRT	
	DRUMMOND RC	T TAXI RANK INTO ALEXANDRA STREET DAD, LEFT INTO LORNE STREET, INTO R ROUTE IN REVERSE	, RIGHT INTO HARDING STREET, LEFT INTO ALB 103, LEFT INTO KEMPS ROAD AND PROCEED TO	ERT STREET, INTO EXTENSION ROAD, INTO THE HOSTEL TAXI RANK AND RETURN ALONG
12.9	FROM POST OF RIGHT INTO JAM MOTORS) TO GO SIR FREDERICK AVENUE, TURN TURN RIGHT IN	MMIE DE WAAL ÁVENUE (DRAKENSVIEW OOD STREET (CHRISTIAN CENTRE), TUÍ ( ROAD. TURN TO SYMONDS ROAD, LEF RIGHT INTO CHERRY STREET, TURN RI	T, TURN RIGHT INTO RICHMOND ROAD (SPAR) E 1) TURN RIGHT INTO NTABAMHLOPHE ROAD. TU RN INTO JAMMIE DE WAAL AVENUE, TURN RIGH T INTO GEORGE SMITH STREET, TURN LEFT INT GHT INTO ABELIA STREET, TURN, RIGHT INTO B ZABETH AVENUE, TURN LEFT INTO SUBWAY RO/ G THE FORWARD ROUTE IN REVERSE.	RN LEFT INTO BRICKHILL ROAD (GERRY'S I INTO DOVETREE AVENUE, TURN RIGHT TO O BRICKHILL, TURN LEFT INTO ELIZABETH RICKHILL ROAD, LEFT INTO BROOM ROAD,
12.10	FROM APPROVE NTABAMHLOPH	E ROAD, OFFLOADING ONLY, PASS SHA	79 LOADING AND OFFLOADING INTO EMTSHEZI YAMOYA, NEWLANDS, LOCKSLOY AND WEMBEZ ALEXANDRA STREET INTO TAXI RANK AND RET	ZI, INTO MARTIN ROAD, HELLET ROAD,
		HARRY MILLER ROAD, SUBWAY ROAD, OADING AND RETURN.	ALBERT STREET, PHILLIP STREET, ALONG ALE	KANDRA STREET INTO TAXI RANK
		HARRY MILLER ROAD, SUBWAY ROAD, OADING AND RETURN.	ALBERT STREET, PHILLIP STREET, ALONG ALE	KANDRA STREET INTO TAXI RANK
12.11	FROM MHUBHE AND TURN RIGH TURN LEFT INTO FROM MHUBHE	HT INTO P29 NTABAMHLOPHE ROAD, OF O ALEXANDRA STREET INTO TAXI RANK NI ALONG P17, DALTON, LOADING AND	O OFFLOADING ALONG THE WAY. PASS GREYST FLOADING, INTO MARTIN ROAD, HELLET ROAD, AND RETURN ALONG THE FORWARD ROUTE IN OFFLOADING ALONG THE WAY, PASS GREYSTO FREET, AND TURN LEFT INTO ALEXANDRA STRE	RICHMOND ROAD, CONNOR STREET, AND REVERSE. NE, BLUE HAZE, INTO P29 NTABAMHLOPHE
		HARRY MILLER ROAD, RIGHT INTO SUE THE TAXI RANK AND RETURN.	BWAY ROAD, RIGHT INTO ALBERT STREET, LEFT	INTO PHILLIP STREET, INTO ALEXANDRA
	FROM P29. INTO AND RETURN.	) HARY MILLER ROAD, INTO SUBWAY RO	DAD, INTO ALBERT STREET INTO PHILLIPS STRE	ET INTO ALEXANDRA STREET INTO TAXI RANK
12.12	2202EN2202EN0	00050205 - MDWEBU TO ESCOURT		
	LOCHSLOY, WE		ONG D1382, LEFT INTO P29, PASS EMTSHEZI HI AD, RICHMOND ROAD, CONNOR STREET, LEFT	
12.13	2202EN2202EN0	00050206 - PHAPHAKHULU TO ESCOURT		
	LOADING AND C	OFFLOADING AND TURN RIGHT INTO R7	SAGITTARIUS AVENUE, PHAPHAKHULU INTO R74 4, INTO R103, INTO LORNE STREET, INTO HARDI IG, LOADING AND RETURN ALONG THE FORWAF	NG STREET AND TURN RIGHT INTO

		<b>transport</b> Department: Transport <b>Province of KwaZulu-Natal</b>		GAZETTE LGKZNG47-2023-FEB REGION: ALL
12.14	FROM APPROVE LOADING AND C INTO MARTIN RO	OFFLOADING, PASS SHAYAMOYA, NEW	TO BOSHI, INTO SHAYAMOYA A, INTO SHAYAMO LANDS, LOCHSLOY, WEMBEZI, OFFLOADING ON JOAD, CONNOR STREET, INTO ALEXANDRA STR IN REVERSE.	LY,
			, ALBERT STREET, ALONG ALEXANDRA STREET	INTO THE TAXI RANK AND
	1.BACON FACTO STREET INTO 1 2.NARROWTEX	INTO LOSKOP ROAD. FO BROOMCLIFFE ROAD. FO BANK ROAD.	T INTO ALEXANDRA	
12.15	FROM APPROVE SCHOOL, INTO HELLET ROAD, I AND RETURN AI	P29, NTABAMHLOPHE ROAD, OFFLOAD RICHMOND ROAD, CONNOR STREET AI LONG THE FORWARD ROUTE IN REVEF		KSLOY, WEMBEZI INTO A MARTIN ROAD, THE TAXI RANK, OFFLOADING AND LOADING
	AND RETURN.		, ALBERT STREET ALONG ALEXANDRA STREET,	INTO THE TAXI RANK, OFFLOADING, LOADING
12.16	FROM APPROVE	I SCHOOL, SHAYAMOYA, NÈWLANDS, L ND ROAD, CONNOR STREET, TURN LEF	LONG D1241, LEFT INTO P29 NTABAMHLOPHE R OCHSLOY, WEMBEZI INTO MARTIN ROAD, HELLB T INTO ALEXANDRA STREET INTO THE TAXI RAM	T
			, ALBERT STREET, PHILLIP STREET ALONG ALEX	ANDRA STREET INTO THE TAXI RANK AND
	SETTING DOWN	AND PICKING UP PASSENGERS:		
	STREET INTO 2.NARROWTEX	INTO LOSKOP ROAD. FO BROOMCLIFFE ROAD. FO BANK ROAD.	Γ INTO ALEXANDRA	
12.17	2202EN2202EN0	0050216 - ESTCOURT TO FORDEVILLE.		
	AVENUE, STRAI	GHT TO 8TH AVENUE, LEFT TO 9TH AVI	RDING STREET, LEFT BOUGINVILLEA AND TURN ENUE, LEFT TO 6TH AVENUE, RIGHT TO 4TH AVE D BACK TO HIBISCUS AVENUES, LEFT INTO CANI THE FORWARD ROUTE IN REVERSE	NUE, LEFT TO 3RD AVENUE STREET, LEFT
12.18	FROM APPROVE WAY. UP TO WE		N AND TURN LEFT INTO P29 NTABAMHLOPHE RC ARTIN ROAD, HELLET ROAD, RICHMOND ROAD, RWARD ROUTE IN REVERSE.	

		transport		GAZETTE	
02		Department:		LGKZNG47-2023-FEB	
4	ALL ALL ALL ALL ALL ALL ALL ALL ALL ALL	Transport Province of KwaZulu-Natal		REGION: ALL	
1)	Application Num	iber: APP0151015	2)	Gazette Number: LGKZNG47-2023-FEB	
3)	Applicant: DA SI ID NO. 68021454	THOLE	4)	Applicant Address: P.O BOX 1500 ESTCOURT	
	Existing Licence ID NO. NOT APP	Holder: NOT APPLICABLE LICABLE	6)	3310 Existing Licence Holder Address: NOT APPLICABLE	
7)	Type of applicat	ion: NEW OPERATING LICENCE	8)	Operating Licence Number: NOTAVAILABLE	
	Vehicle Type: M		10)	1 X 15 (SEATED) + 0 (STANDING)	
,	Region: UTHUKE				
12.1		0050211 - WEMBEZI TO ESCOURT			
	FROM APPROVED TAXI RANK IN WEMBEZI TO APPROVED TAXI RANK IN ESCOURT AND WEMBEZI RANK, INTO LONGHOMES, MAHHASHINI, KHWEZI, V. Q. DEPO, FIVE ROOM, NKWEZELA, TURN LEFT TO LOCKSLOY, NEWLANDS, LOADING AND OFFLOADING AND TURN INTO C SECTION LOADING AND OFFLOADING TURN RIGHT INTO P29 NTABAMHLOPHE ROAD INTO MARTIN ROAD, HELLET ROAD, CONNOR STREET AND TURN LEFT INTO ALEXANDRA STREET INTO TAXI RANK, OFFLOADING AND LOADING AND RETURN ALONG THE FORWARD ROUTE IN REVERSE.				
	ALTERNATIVE ROUTE				
	FROM P29 NTABAMHLOPHE ROAD, INTO HARRY MILLER ROAD, SUBWAY ROAD, ALBERT STREET, PHILLIP STREET, AND TURN RIGHT INTO ALEXANDRA STREET INTO TAXI RANK. OFFLOADING, LOADING AND RETURN THE FORWARD ROUTE IN REVERSE.				
	SETTING DOWN	AND PICKING UP PASSENGERS:			
	1. BACON FACTORY ROAD R103 INTO CONNOR STREET INTO ALEXANDRA STREET INTO TAXI RANK. 2. NARROWTEX INTO LOSKOP ROAD. 3. MASONITE INTO BROOMCLIFFE ROAD. 4. MASONITE INTO BANK ROAD. 5. MOSAIC INTO BANK ROAD.				
12.2	2202EN2202DR10	0050199 - HLATHIKHULU TO MOOI RIVER			
	FROM HLATHIKH ROUTE IN REVER		K. 0088 N	1001 RIVER TAXI RANK AND RETURN ALONG THE FORWARD	
12.3	FROM APPROVE PROCEED ALON	G P29 OFFLOADING, PASS SHAYAMOYA, NEWLANDS, LOCK ID ROAD, CONNOR STREET, TURN LEFT TO ALEXANDRA ST	SLOY, V	DADING TOWARDS ESCOURT PASS UMTSHEZI HIGH SCHOOL, VEMBEZI TOWNSHIP ALONG P29 INTO MARTIN ROAD, HELLET ITO TAXI RANK OFFLOAD AND LOAD AND RETURN ALONG	
	ALTERNATIVE R	OUTE HARRY MILLER ROAD, ALBERT STREET, INTO PHILLIP STRE	FT AND	ALONG ALEXANDRA STREET. INTO TAXI BANK	
12.4	2202EN2202EN00 FROM APPROVE	0050183 - ESTCOURT TO MABHALONINI	O DRUN	MOND ROAD, LEFT INTO ALBERT STREET, RIGHT INTO PHILLIP	
12.5	FROM APPROVE	0050184 - ESIGODLWENI TO ESTCOURT D TAXI RANK IN ESIGODLWENI, INTO R17, INTO AND ALONG LEXANDRA TAXI RANK AND RETURN ALONG FORWARD ROI		NTO LORNE STREET, INTO HARDING STREET, INTO ALEXANDRA REVERSE.	
12.6	2202EN2202EN00	0050197 - GCINUSIZI TO ESCOURT			
	SCHOOL, PROCE			ND OFFLOADING TOWARDS ESCOURT PASS MTSHEZI HIGH NNOR STREET, LEFT INTO ALEXANDRA STREET, INTO TAXI RANK	
	ALTERNATIVE R	OUTE.			
		INTO HARRY MILLER ROAD, RIGHT INTO SUBWAY ROAD, RI INK AND RETURN ALONG FORWARD ROTE IN REVERSE.	GHT INT	O ALBERT STREET, LEFT INTO PHILLIP STREET INTO ALEXANDRA	
	SETTING DOWN	AND PICKING UP PASSENGERS:			
	1. BACON FACTORY ROAD R103 INTO CONNOR STREET INTO ALEXANDRA STREET INTO TAXI RANK. 2. NARROWTEX INTO LOSKOP ROAD; 3. MASONITE INTO BROOMCLIFFE ROAD; 4. MOSAIC INTO BANK ROAD.				

		transport       Department:       Transport	GAZETTE LGKZNG47-2023-FEB REGION: ALL
	AND AND AND AND AND AND AND AND AND AND	Province of KwaZulu-Natal	REGION. ALL
12.7	2202EN2202EN	100050198 - HLATHIKHULU TO ESCOURT	
	POLICE STATI	ON, TURN TO P29 LOADING ALONG THE ROUTE	TO P391, ALONG D1240, PROCEED ALONG P28-9 VIA NHLALAKAHLE NTABAMHLOPHE UP DUTCH GOODHOME, OFFLOADING ONLY ALONG P29 INTO MARTIN ROAD, HELLET LEXANDRA STREET INTO TAXI RANK ESCOURT AND RETURN ALONG FORWARD ROUTE
	FROM APPRO	VED TAXI RANK IN HLATHIKHULU P170, INTO R10 TREET RANK ESCOURT, DIRECT AND RETURN .	3, INTO DRUMMOND ROAD, INTO ALBERT STREET INTO HARDING STREET, INTO
	FROM APPRO	VED TAXI RANK IN HLATHIKHULU P171 INTO R10 INDRA STREET INTO TAXI RANK ESCOURT AND I	3, INTO P29, HARRY MILLER ROAD, SUBWAY ROAD, ALBERT STREET, PHILLIP STREET, RETURN.
	FROM APPRO		P379, PASSING KWADLAMINI, KWANDABA, JOIN P29, PROCEED TO HARRY MILLER T, ALEXANDRA STREET, INTO TAXI RANK ESCOURT. OFFLOADING, LOADING AND
	SETTING DOW	IN AND PICKING UP PASSENGERS:	
	2. NARROWTE 3. MASONITE I	TORY ROAD R103 INTO CONNOR STREET INTO / X INTO LOSKOP ROAD; NTO BROOMCLIFFE ROAD; NTO BANK ROAD; AND O BANK ROAD.	ALEXANDRA STREET INTO TAXI RANK.
12.8	2202EN2202EN	100050201 - ESCOURT HOSTEL TO ESCOURT	
	DRUMMOND R	RT TAXI RANK INTO ALEXANDRA STREET, RIGHT ЮАD, LEFT INTO LORNE STREET, INTO R103, LE D ROUTE IN REVERSE	INTO HARDING STREET, LEFT INTO ALBERT STREET, INTO EXTENSION ROAD, INTO FT INTO KEMPS ROAD AND PROCEED TO THE HOSTEL TAXI RANK AND RETURN ALONG
12.9	2202EN2202EN00050202 - ESTCOURT - KOMDAG FROM POST OFFICE TAXI RANK, INTO HARDING STREET, TURN RIGHT INTO RICHMOND ROAD (SPAR) BECOMING ROLLAND HELLET AVENUE, TURN RIGHT INTO JAMMIE DE WAAL AVENUE (DRAKENSVIEW) TURN RIGHT INTO NTABAMHLOPHE ROAD. TURN LEFT INTO BRICKHILL ROAD (GERRY'S MOTORS) TO GOOD STREET (CHRISTIAN CENTRE), TURN INTO JAMMIE DE WAAL AVENUE, TURN RIGHT INTO DOVETREE AVENUE, TURN RIGHT TO SIR FREDERICK ROAD. TURN TO SYMONDS ROAD, LEFT INTO GEORGE SMITH STREET, TURN LEFT INTO BRICKHILL, TURN LEFT INTO ELIZABETH AVENUE, TURN RIGHT INTO CHERRY STREET, TURN RIGHT INTO ABELIA STREET, TURN, RIGHT INTO BRICKHILL ROAD, LEFT INTO BROOM ROAD, TURN RIGHT INTO ALOE STREET, TURN LEFT INTO ELIZABETH AVENUE, TURN RIGHT INTO BRICKHILL ROAD, LEFT INTO BROOM ROAD, TURN RIGHT INTO ALOE STREET, TURN LEFT INTO ELIZABETH AVENUE, TURN LEFT INTO SUBWAY ROAD, TURN RIGHT INTO ALBERT STREET, LEFT INTO HARDING STREET TAXI RANK AND RETURN ALONG THE FORWARD ROUTE IN REVERSE.		
12.10	FROM APPRO	HE ROAD, OFFLOADING ONLY, PASS SHAYAMOY	DING AND OFFLOADING INTO EMTSHEZI HIGH SCHOOL AND TURN RIGHT INTO P29 (A, NEWLANDS, LOCKSLOY AND WEMBEZI, INTO MARTIN ROAD, HELLET ROAD, NDRA STREET INTO TAXI RANK AND RETURN THE FORWARD ROUTE IN REVERSE.
		O HARRY MILLER ROAD, SUBWAY ROAD, ALBER LOADING AND RETURN.	T STREET, PHILLIP STREET, ALONG ALEXANDRA STREET INTO TAXI RANK
		O HARRY MILLER ROAD, SUBWAY ROAD, ALBER LOADING AND RETURN.	T STREET, PHILLIP STREET, ALONG ALEXANDRA STREET INTO TAXI RANK
12.11	FROM MHUBH AND TURN RIG TURN LEFT IN FROM MHUBH	GHT INTO P29 NTABAMHLOPHE ROAD, OFFLOAD TO ALEXANDRA STREET INTO TAXI RANK AND R ENI ALONG P17, DALTON, LOADING AND OFFLO/	DADING ALONG THE WAY. PASS GREYSTONE, HILTON FARM, WEMBEZI OFFLOADING ING, INTO MARTIN ROAD, HELLET ROAD, RICHMOND ROAD, CONNOR STREET, AND ETURN ALONG THE FORWARD ROUTE IN REVERSE. ADING ALONG THE WAY, PASS GREYSTONE, BLUE HAZE, INTO P29 NTABAMHLOPHE AND TURN LEFT INTO ALEXANDRA STREET, INTO TAXI RANK, OFFLOADING, LOADING
		O HARRY MILLER ROAD, RIGHT INTO SUBWAY F THE TAXI RANK AND RETURN.	OAD, RIGHT INTO ALBERT STREET, LEFT INTO PHILLIP STREET, INTO ALEXANDRA
	FROM P29. INT AND RETURN.	TO HARY MILLER ROAD, INTO SUBWAY ROAD, IN	TO ALBERT STREET INTO PHILLIPS STREET INTO ALEXANDRA STREET INTO TAXI RANK
12.12	2202EN2202EN	100050205 - MDWEBU TO ESCOURT	
	LOCHSLOY, W		1382, LEFT INTO P29, PASS EMTSHEZI HIGH SCHOOL, SHAYAMOYA, NEWLANDS, CHMOND ROAD, CONNOR STREET, LEFT INTO ALEXANDRA STREET, INTO TAXI RANK
12.13		100050206 - PHAPHAKHULU TO ESCOURT	
	LOADING AND	OFFLOADING AND TURN RIGHT INTO R74, INTO	ARIUS AVENUE, PHAPHAKHULU INTO R74, WEENEN ROAD AND LEFT TO ESIGODLWENI, R103, INTO LORNE STREET, INTO HARDING STREET AND TURN RIGHT INTO DING AND RETURN ALONG THE FORWARD ROUTE IN REVERSE.

		<b>transport</b> Department: Transport Browings of Kun Zulu Natel		GAZETTE LGKZNG47-2023-FEB REGION: ALL
	SAUL SAUL	Province of KwaZulu-Natal		
12.14		0050207 - SHAYAMOYA TO ESCOURT.		
	LOADING AND C	OFFLOADING, PASS SHAYAMOYA, NEWLA	D BOSHI, INTO SHAYAMOYA A, INTO SHAYAMOYA ANDS, LOCHSLOY, WEMBEZI, OFFLOADING ONLY AD, CONNOR STREET, INTO ALEXANDRA STREE N REVERSE.	, ' ' ' ' ' ' ' ' ' ' ' ' ' ' ' ' ' ' '
	ALTERNATIVE R	OUTE		
		HARRY MILLER ROAD, SUBWAY ROAD, A THE FORWARD ROUTE IN REVERSE.	ALBERT STREET, ALONG ALEXANDRA STREET IN	TO THE TAXI RANK AND
	SETTING DOWN	AND PICKING UP PASSENGERS:		
	STREET INTO 1 2.NARROWTEX	INTO LOSKOP ROAD. FO BROOMCLIFFE ROAD. FO BANK ROAD.	NTO ALEXANDRA	
12.15	FROM APPROVE SCHOOL, INTO HELLET ROAD, F	P29, NTABAMHLOPHE ROAD, OFFLOADIN	BA, MHLUNGWINI SCHOOL, A 1416, LOADING AN IG ONLY PASS SHAYAMOYA, NEWLANDS, LOCKS O TURN LEFT INTO ALEXANDRA STREET INTO TH E.	LOY, WEMBEZI INTO A MARTIN ROAD,
		HARRY MILLER ROAD, SUBWAY ROAD, A	ALBERT STREET ALONG ALEXANDRA STREET, IN	TO THE TAXI RANK, OFFLOADING, LOADING
12.16	2202EN2202EN0	0050210 - SOBABILI TO ESCOURT		
	FROM APPROVED TAXI RANK IN SOBABILI, INTO AND ALONG D1241, LEFT INTO P29 NTABAMHLOPHE ROAD LOADING AND OFFLOADING. PASS EMTSHEZI HIGH SCHOOL, SHAYAMOYA, NEWLANDS, LOCHSLOY, WEMBEZI INTO MARTIN ROAD, HELLET ROAD, RICHMOND ROAD, CONNOR STREET, TURN LEFT INTO ALEXANDRA STREET INTO THE TAXI RANK AND RETURN ALONG THE FORWARD ROUTE IN REVERSE.			
	ALTRERANTIVE	ROUTE		
	FROM P29 INTO RETURN.	HARRY MILLER ROAD, SUBWAY ROAD, A	ALBERT STREET, PHILLIP STREET ALONG ALEXAI	NDRA STREET INTO THE TAXI RANK AND
	SETTING DOWN	AND PICKING UP PASSENGERS:		
	STREET INTO 1 2.NARROWTEX	INTO LOSKOP ROAD. TO BROOMCLIFFE ROAD. TO BANK ROAD.	NTO ALEXANDRA	
12.17	2202EN2202EN0	0050216 - ESTCOURT TO FORDEVILLE.		
	AVENUE, STRAI	GHT TO 8TH AVENUE, LEFT TO 9TH AVEN	DING STREET, LEFT BOUGINVILLEA AND TURN RI IUE, LEFT TO 6TH AVENUE, RIGHT TO 4TH AVENU BACK TO HIBISCUS AVENUES, LEFT INTO CANNA HE FORWARD ROUTE IN REVERSE	JE, LEFT TO 3RD AVENUE STREET, LEFT
12.18	FROM APPROVE WAY. UP TO WE		AND TURN LEFT INTO P29 NTABAMHLOPHE ROAI ATIN ROAD, HELLET ROAD, RICHMOND ROAD, CC WARD ROUTE IN REVERSE.	
12.19	FROM APPROVE STREET, LEFT II ROAD, PROCEE REVERSE ROUT ALTERNATIVE B FROM KHWEZI U STRAIGHT TILL	NTO ALBERT STREET DROP/PICK ALONG D STRAIGHT THEN RIGHT UNNAMED RO/ 'ES TO ESTCOURT TAXI RANK. IACKWARD ROUTE: JNNMAED ROADS WITH PASSENGERS IN	ENGERS TURN RIGHT INTO ALEXANDRA STREET LEFT LORNE STREET CROSSING THE BRIDGE D AD TO KHWEZI DROPPING OFF PASSENGERS AN TO LEFT KEMPS ROAD, TURN RIGHT R103 CROS RIGHT PHILIP STREET THEN RIGHT INTO APPRO	ROP/PICK PROCEED, TURN LEFT KEMPS D PICKING UP PASSENGERS ALONG ROAD IN SING THE BRIDGE BECOMES LORNE STREET

		transport		GAZETTE
Sh		Department:		LGKZNG47-2023-FEB
K	ANNUAL STATE	Transport Province of KwaZulu-Natal		REGION: ALL
1)	Application Num	nber: APP0151016	2)	Gazette Number: LGKZNG47-2023-FEB
<b>'</b>	Applicant: JM M ID NO. 63091553 Association: ES		4)	Applicant Address: P.O BOX 1129 ESTCOURT 3310
	Existing Licence ID NO. NOT APP	• Holder: NOT APPLICABLE LICABLE	6)	Existing Licence Holder Address: NOT APPLICABLE
7)	Type of applicat	ion: NEW OPERATING LICENCE	8)	Operating Licence Number: NOTAVAILABLE
9)	Vehicle Type: M	INIBUS	10)	1 X 15 (SEATED) + 0 (STANDING)
11)	Region: UTHUK	ELA		
12.1	2202EK2202EN0	0050211 - WEMBEZI TO ESCOURT		
	FROM APPROVED TAXI RANK IN WEMBEZI TO APPROVED TAXI RANK IN ESCOURT AND WEMBEZI RANK, INTO LONGHOMES, MAHHASHINI, KHWEZI, V. Q. DEPO, FIVE ROOM, NKWEZELA, TURN LEFT TO LOCKSLOY, NEWLANDS, LOADING AND OFFLOADING AND TURN INTO C SECTION LOADING AND OFFLOADING TURN RIGHT INTO P29 NTABAMHLOPHE ROAD INTO MARTIN ROAD, HELLET ROAD, CONNOR STREET AND TURN LEFT INTO ALEXANDRA STREET INTO TAXI RANK, OFFLOADING AND LOADING AND RETURN ALONG THE FORWARD ROUTE IN REVERSE.			
	ALTERNATIVE R	OUTE		
	FROM P29 NTABAMHLOPHE ROAD, INTO HARRY MILLER ROAD, SUBWAY ROAD, ALBERT STREET, PHILLIP STREET, AND TURN RIGHT INTO ALEXANDRA STREET INTO TAXI RANK. OFFLOADING, LOADING AND RETURN THE FORWARD ROUTE IN REVERSE.			
	SETTING DOWN	AND PICKING UP PASSENGERS:		
	2. NARROWTEX		A STREET	INTO TAXI RANK.
12.2	2202EN2202DR1	0050199 - HLATHIKHULU TO MOOI RIVER		
	ROUTE IN REVE	RSE.		1001 RIVER TAXI RANK AND RETURN ALONG THE FORWARD
12.3	2202EN2202EN0 PASSENGERS E			I THE PROVINCE KZN ONLY. NO PICKING OR SETTING DOWN OF
12.4	FROM APPROVE ALEXANDRA STR			TO R103, INTO LORNE STREET, INTO HARDING STREET, INTO RN ALONG THE FORWARD ROUTE IN REVERSE (SUBJECT TO
	APPROVED TAX SETTING DOWN 1. BACON FACTO	ED TAXI RANK IN FRERE, TURN RIGHT INTO R103, INTO LC RANK IN ALEXANDRA STREET AND RETURN ALONG FOF AND PICKING UP PASSENGERS. DRY ROAD R103 INTO CONNOR STREET INTO ALEXANDR/	RWARD RO	
12.5	2202EN2202EN00050182 - DUTCH GOODHOME - ESTCOURT FROM APPROVED TAXI RANK IN D1246, DUTCH GOODHOME TURN RIGHT TO P29 LOADING TOWARDS ESCOURT PASS UMTSHEZI HIGH SCHOOL, PROCEED ALONG P29 OFFLOADING, PASS SHAYAMOYA, NEWLANDS, LOCKSLOY, WEMBEZI TOWNSHIP ALONG P29 INTO MARTIN ROAD, HELLET ROAD, RICHMOND ROAD, CONNOR STREET, TURN LEFT TO ALEXANDRA STREET INTO TAXI RANK OFFLOAD AND LOAD AND RETURN ALONG FORWARD ROUTE IN REVERSE.			
	ALTERNATIVE R FROM P29 INTO	OUTE HARRY MILLER ROAD, ALBERT STREET, INTO PHILLIP ST	REET AND	) ALONG ALEXANDRA STREET, INTO TAXI RANK.
12.6	FROM APPROVE STREET, INTO A	LEXANDRA STREET, INTO ALEXANDRA STREET TAXI RAN		MOND ROAD, LEFT INTO ALBERT STREET, RIGHT INTO PHILLIP TURN ALONG THE FORWARD ROUTE IN REVERSE.
12.7	FROM APPROVE	0050184 - ESIGODLWENI TO ESTCOURT D TAXI RANK IN ESIGODLWENI, INTO R17, INTO AND ALO LEXANDRA TAXI RANK AND RETURN ALONG FORWARD R		NTO LORNE STREET, INTO HARDING STREET, INTO ALEXANDRA IEVERSE.

		transport		0 A 7 F T F
2		transport		GAZETTE
1		Department: Transport		LGKZNG47-2023-FEB
	State - State	Province of KwaZulu-Natal		REGION: ALL
12.8	2202EN2202EN	00050198 - HLATHIKHULU TO ESCOURT		
	POLICE STATIC ROAD, RICHMO IN REVERSE. OR	DN, TURN TO P29 LOADING ALONG THE RC ND ROAD, CONNOR STREET, TURN LET IN		NLY ALONG P29 INTO MARTIN ROAD, HELLET COURT AND RETURN ALONG FORWARD ROUTE
	ALEXANDRA ST OR	FREET RANK ESCOURT, DIRECT AND RET		
		'ED TAXI RANK IN HLATHIKHULU P171 INT( NDRA STREET INTO TAXI RANK ESCOURT	) R103, INTO P29, HARRY MILLER ROAD, SUBW AND RETURN.	/AY ROAD, ALBERT STREET, PHILLIP STREET,
	FROM APPROV		JOIN P379, PASSING KWADLAMINI, KWANDAB/ TREET, ALEXANDRA STREET, INTO TAXI RANK	
	SETTING DOWN	N AND PICKING UP PASSENGERS:		
	2. NARROWTEX 3. MASONITE IN	K INTO LOSKOP ROAD; NTO BROOMCLIFFE ROAD; NTO BANK ROAD; AND	NTO ALEXANDRA STREET INTO TAXI RANK.	
12.9	2202EN2202EN	00050200 - ESCOURT TO HOSPITAL.		
			REET, LEFT INTO ALBERT STREET, RIGHT INT( 103, INTO LORNE STREET, INTO HARDING STRI	O DRUMMOND ROAD, INTO LORNE STREET EET, INTO ALEXANDRA STREET INTO THE TAXI
	OR			
		I RANK INTO ALEXANDRA STREET, LEFT IN JTE IN REVERSE.	ITO HARDING STREET, INTO THE R103 AND PF	OCEED TO COLITA AND RETURN ALONG THE
12.10	2202EN2202EN	00050201 - ESCOURT HOSTEL TO ESCOUF	RT	
	DRUMMOND RO		RIGHT INTO HARDING STREET, LEFT INTO ALB 33, LEFT INTO KEMPS ROAD AND PROCEED TO	ERT STREET, INTO EXTENSION ROAD, INTO THE HOSTEL TAXI RANK AND RETURN ALONG
12.11	FROM APPROV	IE ROAD, OFFLOADING ONLY, PASS SHAY	LOADING AND OFFLOADING INTO EMTSHEZI I AMOYA, NEWLANDS, LOCKSLOY AND WEMBEZ LEXANDRA STREET INTO TAXI RANK AND RET	ZI, INTO MARTIN ROAD, HELLET ROAD,
		) HARRY MILLER ROAD, SUBWAY ROAD, A LOADING AND RETURN.	LBERT STREET, PHILLIP STREET, ALONG ALE	XANDRA STREET INTO TAXI RANK
		) HARRY MILLER ROAD, SUBWAY ROAD, A LOADING AND RETURN.	LBERT STREET, PHILLIP STREET, ALONG ALE	XANDRA STREET INTO TAXI RANK
12.12	FROM MHUBHE AND TURN RIGH TURN LEFT INT FROM MHUBHE	HT INTO P29 NTABAMHLOPHE ROAD, OFFI O ALEXANDRA STREET INTO TAXI RANK A ENI ALONG P17, DALTON, LOADING AND OI	DFFLOADING ALONG THE WAY. PASS GREYST LOADING, INTO MARTIN ROAD, HELLET ROAD, IND RETURN ALONG THE FORWARD ROUTE IN FFLOADING ALONG THE WAY, PASS GREYSTO IEET, AND TURN LEFT INTO ALEXANDRA STRE	RICHMOND ROAD, CONNOR STREET, AND I REVERSE. INE, BLUE HAZE, INTO P29 NTABAMHLOPHE
		) HARRY MILLER ROAD, RIGHT INTO SUBV THE TAXI RANK AND RETURN.	VAY ROAD, RIGHT INTO ALBERT STREET, LEFT	INTO PHILLIP STREET, INTO ALEXANDRA
	FROM P29. INTO AND RETURN.	O HARY MILLER ROAD, INTO SUBWAY ROA	AD, INTO ALBERT STREET INTO PHILLIPS STRE	ET INTO ALEXANDRA STREET INTO TAXI RANK
12.13	2202EN2202EN	00050205 - MDWEBU TO ESCOURT		
	LOCHSLOY, WE		NG D1382, LEFT INTO P29, PASS EMTSHEZI HI( D, RICHMOND ROAD, CONNOR STREET, LEFT	
12.14	2202EN2202EN	00050206 - PHAPHAKHULU TO ESCOURT		
	LOADING AND	OFFLOADING AND TURN RIGHT INTO R74,	AGITTARIUS AVENUE, PHAPHAKHULU INTO R74 INTO R103, INTO LORNE STREET, INTO HARDI 6, LOADING AND RETURN ALONG THE FORWAF	

		<b>transport</b> Department: Transport Province of KwaZulu-Natal	GAZETTE LGKZNG47-2023-FEB REGION: ALL
40.45			
12.15	FROM APPROVE LOADING AND O INTO MARTIN RO	FFLOADING, PASS SHAYAMOYA, NEWLAN	OSHI, INTO SHAYAMOYA A, INTO SHAYAMOYA B , RIGHT INTO P29, NTABAMHLOPHE ROAD, OS, LOCHSLOY, WEMBEZI, OFFLOADING ONLY, ), CONNOR STREET, INTO ALEXANDRA STREET INTO THE TAXI RANK. OFFLOADING, EVERSE.
	ALTERNATIVE R	OUTE	
		HARRY MILLER ROAD, SUBWAY ROAD, ALI THE FORWARD ROUTE IN REVERSE.	BERT STREET, ALONG ALEXANDRA STREET INTO THE TAXI RANK AND
	SETTING DOWN	AND PICKING UP PASSENGERS:	
	STREET INTO T 2.NARROWTEX I	NTO LOSKOP ROAD. O BROOMCLIFFE ROAD. O BANK ROAD.	O ALEXANDRA
12.16	16 2202EN2202EN00050208 - ESTCOURT TO ESTCOURT FROM APPROVED TAXI RANK IN MVUNDLWENI KWANDABA, MHLUNGWINI SCHOOL, A 1416, LOADING AND OFFLOADING INTO EMTSHEZI HIGH SCHOOL, INTO P29, NTABAMHLOPHE ROAD, OFFLOADING ONLY PASS SHAYAMOYA, NEWLANDS, LOCKSLOY, WEMBEZI INTO A MARTIN ROAD, HELLET ROAD, RICHMOND ROAD, CONNOR STREET AND TURN LEFT INTO ALEXANDRA STREET INTO THE TAXI RANK, OFFLOADING AND LOADING AND RETURN ALONG THE FORWARD ROUTE IN REVERSE.		ONLY PASS SHAYAMOYA, NEWLANDS, LOCKSLOY, WEMBEZI INTO A MARTIN ROAD,
	ALTERNATIVE FROM P29 INTO AND RETURN.	HARRY MILLER ROAD, SUBWAY ROAD, ALI	ERT STREET ALONG ALEXANDRA STREET, INTO THE TAXI RANK, OFFLOADING, LOADING
12.17	2202EN2202EN0	0050210 - SOBABILI TO ESCOURT	
	EMTSHEZI HIGH	SCHOOL, SHAYAMOYA, NEWLANDS, LOCH	G D1241, LEFT INTO P29 NTABAMHLOPHE ROAD LOADING AND OFFLOADING. PASS SLOY, WEMBEZI INTO MARTIN ROAD, HELLET TO ALEXANDRA STREET INTO THE TAXI RANK AND RETURN ALONG THE FORWARD ROUTE
	ALTRERANTIVE	ROUTE	
	FROM P29 INTO RETURN.	HARRY MILLER ROAD, SUBWAY ROAD, ALI	BERT STREET, PHILLIP STREET ALONG ALEXANDRA STREET INTO THE TAXI RANK AND
	SETTING DOWN	AND PICKING UP PASSENGERS:	
	STREET INTO T 2.NARROWTEX I	NTO LOSKOP ROAD. O BROOMCLIFFE ROAD. O BANK ROAD.	O ALEXANDRA
12.18	FROM APPROVE WAY. UP TO WE		D TURN LEFT INTO P29 NTABAMHLOPHE ROAD LOADING AND OFFLOADING ALONG THE N ROAD, HELLET ROAD, RICHMOND ROAD, CONNOR STREET ,TURN INTO ALEXANDRA RD ROUTE IN REVERSE.
12.19	FROM APPROVE STREET, LEFT IN ROAD, PROCEEI REVERSE ROUT ALTERNATIVE B, FROM KHWEZI U STRAIGHT TILL I	ITO ALBERT STREET DROP/PICK ALONG LI O STRAIGHT THEN RIGHT UNNAMED ROAD ES TO ESTCOURT TAXI RANK. ACKWARD ROUTE: INNMAED ROADS WITH PASSENGERS INT(	GERS TURN RIGHT INTO ALEXANDRA STREET CROSSING ROBOTS TURN RIGHT PATERSON EFT LORNE STREET CROSSING THE BRIDGE DROP/PICK PROCEED, TURN LEFT KEMPS TO KHWEZI DROPPING OFF PASSENGERS AND PICKING UP PASSENGERS ALONG ROAD IN PLEFT KEMPS ROAD, TURN RIGHT R103 CROSSING THE BRIDGE BECOMES LORNE STREET GHT PHILIP STREET THEN RIGHT INTO APPROVED TAXI RANK IN ESTCOURT

		transport				
		Transport Province of KwaZulu-Natal			LGKZNG47-2023-FEB REGION: ALL	
	Annelisation Num					
3)	Applicant: NI NE ID NO. 55022003		2) 4)	<b>Ap</b> PC	izette Number: LGKZNG47-2023-FEB plicant Address: ) BOX 1751 ITCOURT 10	
	Existing Licence ID NO. NOT APP	e Holder: NOT APPLICABLE PLICABLE	6)	Ex	isting Licence Holder Address: DT APPLICABLE	
7)	Type of applicat	tion: NEW OPERATING LICENCE	8)	Ор	erating Licence Number: NOTAVAILABLE	
	Vehicle Type: M Region: UTHUK		10)	1)	(15 (SEATED) + 0 (STANDING)	
, 12.1	2202EK2202EN0	0050211 - WEMBEZI TO ESCOURT				
	FROM APPROVED TAXI RANK IN WEMBEZI TO APPROVED TAXI RANK IN ESCOURT AND WEMBEZI RANK, INTO LONGHOMES, MAHHASHINI, KHWEZI, V. Q. DEPO, FIVE ROOM, NKWEZELA, TURN LEFT TO LOCKSLOY, NEWLANDS, LOADING AND OFFLOADING AND TURN INTO C SECTION LOADING AND OFFLOADING TURN RIGHT INTO P29 NTABAMHLOPHE ROAD INTO MARTIN ROAD, HELLET ROAD, CONNOR STREET AND TURN LEFT INTO ALEXANDRA STREET INTO TAXI RANK, OFFLOADING AND LOADING AND RETURN ALONG THE FORWARD ROUTE IN REVERSE.					
	ALTERNATIVE F	ROUTE				
	ALEXANDRA ST	REET INTO TAXI RANK. OFFLOADING, LOADING			STREET, PHILLIP STREET, AND TURN RIGHT INTO ARD ROUTE IN REVERSE.	
	SETTING DOWN	I AND PICKING UP PASSENGERS:				
	1. BACON FACTORY ROAD R103 INTO CONNOR STREET INTO ALEXANDRA STREET INTO TAXI RANK. 2. NARROWTEX INTO LOSKOP ROAD. 3. MASONITE INTO BROMCLIFFE ROAD. 4. MASONITE INTO BANK ROAD. 5. MOSAIC INTO BANK ROAD.					
12.2	2202EN2202DR1	0050199 - HLATHIKHULU TO MOOI RIVER				
	FROM HLATHIKI ROUTE IN REVE		7, INTO K. P. X. 0088	MOOI	RIVER TAXI RANK AND RETURN ALONG THE FORWARD	
12.3	FROM APPROVE ALEXANDRA ST		A STREET AND RET		103, INTO LORNE STREET, INTO HARDING STREET, INTO LONG THE FORWARD ROUTE IN REVERSE (SUBJECT TO	
	APPROVED TAX SETTING DOWN 1. BACON FACT 2. NARROWTEX	ED TAXI RANK IN FRERE, TURN RIGHT INTO R10 (I RANK IN ALEXANDRA STREET AND RETURN A I AND PICKING UP PASSENGERS. ORY ROAD R103 INTO CONNOR STREET INTO A INTO LOSKOP ROAD.	ALONG FORWARD R	OUTE		
		TO BROOMCLIFFE ROAD. TO BANK ROAD. BANK ROAD				
12.4	2202EN2202EN0 FROM APPROVE PROCEED ALON ROAD, RICHMO	0050182 - DUTCH GOODHOME - ESTCOURT ED TAXI RANK IN D1246, DUTCH GOODHOME TU NG P29 OFFLOADING, PASS SHAYAMOYA, NEWI	LANDS, LOCKSLOY,	WEMB	NG TOWARDS ESCOURT PASS UMTSHEZI HIGH SCHOOL, IEZI TOWNSHIP ALONG P29 INTO MARTIN ROAD, HELLET AXI RANK OFFLOAD AND LOAD AND RETURN ALONG	
	ALTERNATIVE F	ROUTE HARRY MILLER ROAD, ALBERT STREET, INTO I			NG ALEXANDRA STREET, INTO TAXI RANK	
12.5	2202EN2202EN0 FROM APPROVE	00050183 - ESTCOURT TO MABHALONINI	NG R103, INTO DRU	MMON	D ROAD, LEFT INTO ALBERT STREET, RIGHT INTO PHILLIP	
12.6	FROM APPROVE	0050184 - ESIGODLWENI TO ESTCOURT ED TAXI RANK IN ESIGODLWENI, INTO R17, INTO ALEXANDRA TAXI RANK AND RETURN ALONG FO			LORNE STREET, INTO HARDING STREET, INTO ALEXANDRA RSE.	
12.7	2202EN2202EN0	00050197 - GCINUSIZI TO ESCOURT				
	SCHOOL, PROC				OFFLOADING TOWARDS ESCOURT PASS MTSHEZI HIGH R STREET, LEFT INTO ALEXANDRA STREET, INTO TAXI RANK	
	ALTERNATIVE F	ROUTE.				
		INTO HARRY MILLER ROAD, RIGHT INTO SUBW ANK AND RETURN ALONG FORWARD ROTE IN F		ITO AL	BERT STREET, LEFT INTO PHILLIP STREET INTO ALEXANDRA	
	SETTING DOWN	I AND PICKING UP PASSENGERS:				
	2. NARROWTEX	ORY ROAD R103 INTO CONNOR STREET INTO A INTO LOSKOP ROAD; TO BROOMCLIFFE ROAD; BANK ROAD.	ALEXANDRA STREE	T INTO	TAXI RANK.	

		transport	GAZETTE
(		Department:	LGKZNG47-2023-FEB
	Allenand Ballie	Transport <b>Province of KwaZulu-Natal</b>	REGION: ALL
12.8	2202EN2202EN0	0050198 - HLATHIKHULU TO ESCOURT	
	FROM APPROVI POLICE STATIO ROAD, RICHMO IN REVERSE.	ED TAXI RANK IN HLATHIKHULU INTO C13 N, TURN TO P29 LOADING ALONG THE R	926, INTO P391, ALONG D1240, PROCEED ALONG P28-9 VIA NHLALAKAHLE NTABAMHLOPHE DUTE UP DUTCH GOODHOME, OFFLOADING ONLY ALONG P29 INTO MARTIN ROAD, HELLET NTO ALEXANDRA STREET INTO TAXI RANK ESCOURT AND RETURN ALONG FORWARD ROUTE
		ED TAXI RANK IN HLATHIKHULU P170, INT REET RANK ESCOURT, DIRECT AND RET	O R103, INTO DRUMMOND ROAD, INTO ALBERT STREET INTO HARDING STREET, INTO URN .
	FROM APPROV	ED TAXI RANK IN HLATHIKHULU P171 INT DRA STREET INTO TAXI RANK ESCOURT	O R103, INTO P29, HARRY MILLER ROAD, SUBWAY ROAD, ALBERT STREET, PHILLIP STREET, AND RETURN.
	FROM APPROV		I JOIN P379, PASSING KWADLAMINI, KWANDABA, JOIN P29, PROCEED TO HARRY MILLER TREET, ALEXANDRA STREET, INTO TAXI RANK ESCOURT. OFFLOADING, LOADING AND
		AND PICKING UP PASSENGERS:	
	2. NARROWTEX 3. MASONITE IN	INTO LOSKOP ROAD; TO BROOMCLIFFE ROAD; TO BANK ROAD; AND	INTO ALEXANDRA STREET INTO TAXI RANK.
12.9	FROM POST OF RIGHT INTO JAM MOTORS) TO GI SIR FREDERICK AVENUE, TURN TURN RIGHT IN	IMIE DE WAAL AVENUE (DRAKENSVIEW) DOD STREET (CHRISTIAN CENTRE), TUR ROAD. TURN TO SYMONDS ROAD, LEFT RIGHT INTO CHERRY STREET, TURN RIG	, TURN RIGHT INTO RICHMOND ROAD (SPAR) BECOMING ROLLAND HELLET AVENUE, TURN TURN RIGHT INTO NTABAMHLOPHE ROAD. TURN LEFT INTO BRICKHILL ROAD (GERRY'S N INTO JAMMIE DE WAAL AVENUE, TURN RIGHT INTO DOVETREE AVENUE, TURN RIGHT TO INTO GEORGE SMITH STREET, TURN LEFT INTO BRICKHILL, TURN LEFT INTO ELIZABETH IHT INTO ABELIA STREET, TURN, RIGHT INTO BRICKHILL ROAD, LEFT INTO BROOM ROAD, ABETH AVENUE, TURN LEFT INTO SUBWAY ROAD, TURN RIGHT INTO ALBERT STREET, LEFT I THE FORWARD ROUTE IN REVERSE.
12.10	FROM APPROVI	E ROAD, OFFLOADING ONLY, PASS SHAY	9 LOADING AND OFFLOADING INTO EMTSHEZI HIGH SCHOOL AND TURN RIGHT INTO P29 (AMOYA, NEWLANDS, LOCKSLOY AND WEMBEZI, INTO MARTIN ROAD, HELLET ROAD, LEXANDRA STREET INTO TAXI RANK AND RETURN THE FORWARD ROUTE IN REVERSE.
		HARRY MILLER ROAD, SUBWAY ROAD, A OADING AND RETURN.	ALBERT STREET, PHILLIP STREET, ALONG ALEXANDRA STREET INTO TAXI RANK
		HARRY MILLER ROAD, SUBWAY ROAD, A OADING AND RETURN.	ALBERT STREET, PHILLIP STREET, ALONG ALEXANDRA STREET INTO TAXI RANK
12.11	FROM MHUBHE AND TURN RIGH TURN LEFT INTO FROM MHUBHE	IT INTO P29 NTABAMHLOPHE ROAD, OFF D ALEXANDRA STREET INTO TAXI RANK / NI ALONG P17, DALTON, LOADING AND C	OFFLOADING ALONG THE WAY. PASS GREYSTONE, HILTON FARM, WEMBEZI OFFLOADING LOADING, INTO MARTIN ROAD, HELLET ROAD, RICHMOND ROAD, CONNOR STREET, AND AND RETURN ALONG THE FORWARD ROUTE IN REVERSE. FFLOADING ALONG THE WAY, PASS GREYSTONE, BLUE HAZE, INTO P29 NTABAMHLOPHE REET, AND TURN LEFT INTO ALEXANDRA STREET, INTO TAXI RANK, OFFLOADING, LOADING
		HARRY MILLER ROAD, RIGHT INTO SUB THE TAXI RANK AND RETURN.	WAY ROAD, RIGHT INTO ALBERT STREET, LEFT INTO PHILLIP STREET, INTO ALEXANDRA
	FROM P29. INTO AND RETURN.	) HARY MILLER ROAD, INTO SUBWAY RO	AD, INTO ALBERT STREET INTO PHILLIPS STREET INTO ALEXANDRA STREET INTO TAXI RANK
12.12		0050205 - MDWEBU TO ESCOURT	
	LOCHSLOY, WE		NG D1382, LEFT INTO P29, PASS EMTSHEZI HIGH SCHOOL, SHAYAMOYA, NEWLANDS, ND, RICHMOND ROAD, CONNOR STREET, LEFT INTO ALEXANDRA STREET, INTO TAXI RANK
12.13	2202EN2202EN0	0050206 - PHAPHAKHULU TO ESCOURT	
	LOADING AND C	OFFLOADING AND TURN RIGHT INTO R74	AGITTARIUS AVENUE, PHAPHAKHULU INTO R74, WEENEN ROAD AND LEFT TO ESIGODLWENI, , INTO R103, INTO LORNE STREET, INTO HARDING STREET AND TURN RIGHT INTO G, LOADING AND RETURN ALONG THE FORWARD ROUTE IN REVERSE.
12.14	2202EN2202EN0	0050207 - SHAYAMOYA TO ESCOURT.	
	LOADING AND C	OFFLOADING, PASS SHAYAMOYA, NEWL	D BOSHI, INTO SHAYAMOYA A, INTO SHAYAMOYA B , RIGHT INTO P29, NTABAMHLOPHE ROAD, ANDS, LOCHSLOY, WEMBEZI, OFFLOADING ONLY, VAD, CONNOR STREET, INTO ALEXANDRA STREET INTO THE TAXI RANK. OFFLOADING, N REVERSE.
	ALTERNATIVE F	OUTE	
		HARRY MILLER ROAD, SUBWAY ROAD, / THE FORWARD ROUTE IN REVERSE.	ALBERT STREET, ALONG ALEXANDRA STREET INTO THE TAXI RANK AND
	SETTING DOWN	AND PICKING UP PASSENGERS:	
	STREET INTO 2.NARROWTEX	INTO LOSKOP ROAD. TO BROOMCLIFFE ROAD. TO BANK ROAD.	NTO ALEXANDRA

		transport Department: Transport Province of KwaZulu-Natal	GAZETTE LGKZNG47-2023-FEB REGION: ALL
12.15	FROM APPROVE SCHOOL, INTO I HELLET ROAD, F AND RETURN AL	0050208 - ESTCOURT TO ESTCOURT D TAXI RANK IN MVUNDLWENI KWANDABA 29, NTABAMHLOPHE ROAD, OFFLOADING	, MHLUNGWINI SCHOOL, A 1416, LOADING AND OFFLOADING INTO EMTSHEZI HIGH ONLY PASS SHAYAMOYA, NEWLANDS, LOCKSLOY, WEMBEZI INTO A MARTIN ROAD, URN LEFT INTO ALEXANDRA STREET INTO THE TAXI RANK, OFFLOADING AND LOADING
	ALTERNATIVE FROM P29 INTO AND RETURN.	HARRY MILLER ROAD, SUBWAY ROAD, ALI	BERT STREET ALONG ALEXANDRA STREET, INTO THE TAXI RANK, OFFLOADING, LOADING
12.16	FROM APPROVE EMTSHEZI HIGH	SCHOOL, SHAYAMOYA, NEWLANDS, LOCH	IG D1241, LEFT INTO P29 NTABAMHLOPHE ROAD LOADING AND OFFLOADING. PASS ISLOY, WEMBEZI INTO MARTIN ROAD, HELLET TO ALEXANDRA STREET INTO THE TAXI RANK AND RETURN ALONG THE FORWARD ROUTE
	ALTRERANTIVE FROM P29 INTO RETURN.		BERT STREET, PHILLIP STREET ALONG ALEXANDRA STREET INTO THE TAXI RANK AND
	1.BACON FACTO STREET INTO T 2.NARROWTEX I	NTO LOSKOP ROAD. O BROOMCLIFFE ROAD. O BANK ROAD.	O ALEXANDRA
12.17	2202EN2202EN0 FROM ALEXAND AVENUE, STRAIG	0050216 - ESTCOURT TO FORDEVILLE. RA STREET TAXI RANK, LEFT INTO HARDIN GHT TO 8TH AVENUE, LEFT TO 9TH AVENU AVENUE RIGHT INTO CARNATION ROAD BA	IG STREET, LEFT BOUGINVILLEA AND TURN RIGHT INTO 1ST AVENUE STRAIGHT TO 5TH E, LEFT TO 6TH AVENUE, RIGHT TO 4TH AVENUE, LEFT TO 3RD AVENUE STREET, LEFT CK TO HIBISCUS AVENUES, LEFT INTO CANNA AVENUE, PASS THE FORDEVILLE HALL TO
12.18	2202EN2203BL10 FROM APPROVE WAY. UP TO WE		D TURN LEFT INTO P29 NTABAMHLOPHE ROAD LOADING AND OFFLOADING ALONG THE IN ROAD, HELLET ROAD, RICHMOND ROAD, CONNOR STREET ,TURN INTO ALEXANDRA
12.19	FROM APPROVE STREET, LEFT IN ROAD, PROCEEI REVERSE ROUT ALTERNATIVE B FROM KHWEZI U STRAIGHT TILL I	ITO ALBERT STREET DROP/PICK ALONG LI ) STRAIGHT THEN RIGHT UNNAMED ROAD ES TO ESTCOURT TAXI RANK. ACKWARD ROUTE: INNMAED ROADS WITH PASSENGERS INT(	GERS TURN RIGHT INTO ALEXANDRA STREET CROSSING ROBOTS TURN RIGHT PATERSON FFT LORNE STREET CROSSING THE BRIDGE DROP/PICK PROCEED, TURN LEFT KEMPS TO KHWEZI DROPPING OFF PASSENGERS AND PICKING UP PASSENGERS ALONG ROAD IN D LEFT KEMPS ROAD, TURN RIGHT R103 CROSSING THE BRIDGE BECOMES LORNE STREET IGHT PHILIP STREET THEN RIGHT INTO APPROVED TAXI RANK IN ESTCOURT

		transport		GAZETTE
Q.		Department:		LGKZNG47-2023-FEB
R		Transport Province of KwaZulu-Natal		REGION: ALL
1)	Application Num	nber: APP0151019	2)	Gazette Number: LGKZNG47-2023-FEB
<sup>*</sup>	Applicant: MR D ID NO. 86080211 Association: ES		4)	Applicant Address: P.O BOX 829 ESTCOURT 3310
	Existing Licence ID NO. NOT APP	• Holder: NOT APPLICABLE LICABLE	6)	Existing Licence Holder Address: NOT APPLICABLE
7) .	Type of applicat	ion: NEW OPERATING LICENCE	8)	Operating Licence Number: NOTAVAILABLE
	Vehicle Type: M		10)	1 X 15 (SEATED) + 0 (STANDING)
	Region: UTHUK			
12.1	2202EK2202EN00	0050211 - WEMBEZI TO ESCOURT		
	Q. DEPO, FIVE R OFFLOADING TU	OOM, NKWEZELA, TURN LEFT TO LOCKSLOY, NEWLANDS,	LOADING ROAD, H	NND WEMBEZI RANK, INTO LONGHOMES, MAHHASHINI, KHWEZI, V. 5 AND OFFLOADING AND TURN INTO C SECTION LOADING AND ELLET ROAD, CONNOR STREET AND TURN LEFT INTO ALEXANDRA )RWARD ROUTE IN REVERSE.
	ALTERNATIVE R	OUTE		
		AMHLOPHE ROAD, INTO HARRY MILLER ROAD, SUBWAY R REET INTO TAXI RANK. OFFLOADING, LOADING AND RETUI		
	SETTING DOWN	AND PICKING UP PASSENGERS:		
	2. NARROWTEX		STREET	INTO TAXI RANK.
12.2	2202EN2202DR1	0050199 - HLATHIKHULU TO MOOI RIVER		
	FROM HLATHIKHULU TAXI RANK, INTO P169, PROCEED TO P1-7, INTO K. P. X. 0088 MOOI RIVER TAXI RANK AND RETURN ALONG THE FORWARD ROUTE IN REVERSE.			
12.3	PASSENGERS E			N THE PROVINCE KZN ONLY. NO PICKING OR SETTING DOWN OF
12.4	2202EN2202EN00050181 - CORNFIELDS TO ESCOURT FROM APPROVED TAXI RANK IN CORNFIELDS ALONG D489 LEFT INTO R74, LEFT INTO R103, INTO LORNE STREET, INTO HARDING STREET, INTO ALEXANDRA STREET TO APPROVED TAXI RANK IN ALEXANDRA STREET AND RETURN ALONG THE FORWARD ROUTE IN REVERSE (SUBJECT TO RESTRICTION NUMBER 5, PICKING UP AND SETTING DOWN ENROUTE).			
	ALTERNATIVE ROUTE. FROM APPROVED TAXI RANK IN FRERE, TURN RIGHT INTO R103, INTO LORNE STREET, INTO HARDING STREET, TURN INTO ALEXANDRA STREET INTO APPROVED TAXI RANK IN ALEXANDRA STREET AND RETURN ALONG FORWARD ROUTE IN REVERSE. SETTING DOWN AND PICKING UP PASSENGERS. 1. BACON FACTORY ROAD R103 INTO CONNOR STREET INTO ALEXANDRA STREET INTO TAXI RANK. 2. NARROWTEX INTO LOSKOP ROAD.			
	3. MASONITE INT 4. MASONITE INT 5. MOSAIC INTO			
12.5	2202EN2202EN00050182 - DUTCH GOODHOME - ESTCOURT FROM APPROVED TAXI RANK IN D1246, DUTCH GOODHOME TURN RIGHT TO P29 LOADING TOWARDS ESCOURT PASS UMTSHEZI HIGH SCHOOL, PROCEED ALONG P29 OFFLOADING, PASS SHAYAMOYA, NEWLANDS, LOCKSLOY, WEMBEZI TOWNSHIP ALONG P29 INTO MARTIN ROAD, HELLET ROAD, RICHMOND ROAD, CONNOR STREET, TURN LEFT TO ALEXANDRA STREET INTO TAXI RANK OFFLOAD AND LOAD AND RETURN ALONG FORWARD ROUTE IN REVERSE.			
	ALTERNATIVE R FROM P29 INTO	OUTE HARRY MILLER ROAD, ALBERT STREET, INTO PHILLIP STR	REET AND	) ALONG ALEXANDRA STREET, INTO TAXI RANK.
12.6	FROM APPROVE STREET, INTO A	LEXANDRA STREET, INTO ALEXANDRA STREET TAXI RANK		MOND ROAD, LEFT INTO ALBERT STREET, RIGHT INTO PHILLIP TURN ALONG THE FORWARD ROUTE IN REVERSE.
12.7	2202EN2202EN00050184 - ESIGODLWENI TO ESTCOURT FROM APPROVED TAXI RANK IN ESIGODLWENI, INTO R17, INTO AND ALONG R103, INTO LORNE STREET, INTO HARDING STREET, INTO ALEXANDRA STREET, INTO ALEXANDRA TAXI RANK AND RETURN ALONG FORWARD ROUTE IN REVERSE.			

		transport		GAZETTE
27		Department:		LGKZNG47-2023-FEB
		Transport		REGION: ALL
	State State	Province of KwaZulu-Natal		REGION: ALL
12.8	2202EN2202EN0	00050198 - HLATHIKHULU TO ESCOURT		
	POLICE STATIO	N, TURN TO P29 LOADING ALONG THE R	326, INTO P391, ALONG D1240, PROCEED ALON DUTE UP DUTCH GOODHOME, OFFLOADING OI NTO ALEXANDRA STREET INTO TAXI RANK ES(	
		ED TAXI RANK IN HLATHIKHULU P170, INT REET RANK ESCOURT, DIRECT AND RET	TO R103, INTO DRUMMOND ROAD, INTO ALBER TURN .	T STREET INTO HARDING STREET, INTO
	FROM APPROV	ED TAXI RANK IN HLATHIKHULU P171 INT IDRA STREET INTO TAXI RANK ESCOURT	O R103, INTO P29, HARRY MILLER ROAD, SUBV AND RETURN.	VAY ROAD, ALBERT STREET, PHILLIP STREET,
	FROM APPROV		3 JOIN P379, PASSING KWADLAMINI, KWANDAB STREET, ALEXANDRA STREET, INTO TAXI RANK	
	SETTING DOWN	AND PICKING UP PASSENGERS:		
	2. NARROWTEX 3. MASONITE IN	( INTO LOSKOP ROAD; ITO BROOMCLIFFE ROAD; ITO BANK ROAD; AND	INTO ALEXANDRA STREET INTO TAXI RANK.	
12.9	2202EN2202EN0	00050200 - ESCOURT TO HOSPITAL.		
			IREET, LEFT INTO ALBERT STREET, RIGHT INT 103, INTO LORNE STREET, INTO HARDING STR	O DRUMMOND ROAD, INTO LORNE STREET EET, INTO ALEXANDRA STREET INTO THE TAXI
	OR			
		RANK INTO ALEXANDRA STREET, LEFT I ITE IN REVERSE.	NTO HARDING STREET, INTO THE R103 AND PF	ROCEED TO COLITA AND RETURN ALONG THE
12.10		00050201 - ESCOURT HOSTEL TO ESCOU	RT	
	DRUMMOND RC		RIGHT INTO HARDING STREET, LEFT INTO ALE 03, LEFT INTO KEMPS ROAD AND PROCEED TO	ERT STREET, INTO EXTENSION ROAD, INTO THE HOSTEL TAXI RANK AND RETURN ALONG
12.11	I 2202EN2202EN00050203 - ESTCOURT TO KWA-DLAMINI FROM APPROVED TAXI RANK IN KWA-DLAMINI INTO P379 LOADING AND OFFLOADING INTO EMTSHEZI HIGH SCHOOL AND TURN RIGHT INTO P29 NTABAMHLOPHE ROAD, OFFLOADING ONLY, PASS SHAYAMOYA, NEWLANDS, LOCKSLOY AND WEMBEZI, INTO MARTIN ROAD, HELLET ROAD, RICHMOND ROAD, CONNOR STREET, TURN LEFT INTO ALEXANDRA STREET INTO TAXI RANK AND RETURN THE FORWARD ROUTE IN REVERSE.			ZI, INTO MARTIN ROAD, HELLET ROAD,
		HARRY MILLER ROAD, SUBWAY ROAD, A	ALBERT STREET, PHILLIP STREET, ALONG ALE	XANDRA STREET INTO TAXI RANK
		) HARRY MILLER ROAD, SUBWAY ROAD, A	ALBERT STREET, PHILLIP STREET, ALONG ALE	XANDRA STREET INTO TAXI RANK
12.12	FROM MHUBHE AND TURN RIGH TURN LEFT INTO FROM MHUBHE	HT INTO P29 NTABAMHLOPHE ROAD, OFF O ALEXANDRA STREET INTO TAXI RANK . NI ALONG P17, DALTON, LOADING AND C	OFFLOADING ALONG THE WAY. PASS GREYST "LOADING, INTO MARTIN ROAD, HELLET ROAD, AND RETURN ALONG THE FORWARD ROUTE IN "FFLOADING ALONG THE WAY, PASS GREYSTC REET, AND TURN LEFT INTO ALEXANDRA STRE	RICHMOND ROAD, CONNOR STREET, AND N REVERSE. NE, BLUE HAZE, INTO P29 NTABAMHLOPHE
		) HARRY MILLER ROAD, RIGHT INTO SUB THE TAXI RANK AND RETURN.	WAY ROAD, RIGHT INTO ALBERT STREET, LEFT	I INTO PHILLIP STREET, INTO ALEXANDRA
	FROM P29. INTO AND RETURN.	D HARY MILLER ROAD, INTO SUBWAY RO	AD,INTO ALBERT STREET INTO PHILLIPS STRE	ET INTO ALEXANDRA STREET INTO TAXI RANK
12.13	2202EN2202EN0	00050205 - MDWEBU TO ESCOURT		
	LOCHSLOY, WE		ONG D1382, LEFT INTO P29, PASS EMTSHEZI HI AD, RICHMOND ROAD, CONNOR STREET, LEFT	
12.14	2202EN2202EN00050206 - PHAPHAKHULU TO ESCOURT			
	LOADING AND C	OFFLOADING AND TURN RIGHT INTO R74	AGITTARIUS AVENUE, PHAPHAKHULU INTO R7, , INTO R103, INTO LORNE STREET, INTO HARDI 3, LOADING AND RETURN ALONG THE FORWAI	

		<b>transport</b> Department: Transport Province of KwaZulu-Natal	GAZETTE LGKZNG47-2023-FEB REGION: ALL	
12.15	FROM APPROVE LOADING AND C INTO MARTIN RO	FFLOADING, PASS SHAYAMOYA, NEWLAND	DSHI, INTO SHAYAMOYA A, INTO SHAYAMOYA B , RIGHT INTO P29, NTABAMHLOPHE R S, LOCHSLOY, WEMBEZI, OFFLOADING ONLY, CONNOR STREET, INTO ALEXANDRA STREET INTO THE TAXI RANK. OFFLOADING, VERSE.	DAD,
	ALTERNATIVE R FROM P29 INTO	HARRY MILLER ROAD, SUBWAY ROAD, ALB	ERT STREET, ALONG ALEXANDRA STREET INTO THE TAXI RANK AND	
		THE FORWARD ROUTE IN REVERSE.		
	1.BACON FACTO STREET INTO T 2.NARROWTEX I	NRY ROAD R103 INTO CONNOR STREET INT AXI RANK. NTO LOSKOP ROAD. O BROOMCLIFFE ROAD. O BANK ROAD.	) ALEXANDRA	
12.16	FROM APPROVE SCHOOL, INTO HELLET ROAD, F	P29, NTABAMHLOPHE ROAD, OFFLOADING	MHLUNGWINI SCHOOL, A 1416, LOADING AND OFFLOADING INTO EMTSHEZI HIGH DNLY PASS SHAYAMOYA, NEWLANDS, LOCKSLOY, WEMBEZI INTO A MARTIN ROAD, RN LEFT INTO ALEXANDRA STREET INTO THE TAXI RANK, OFFLOADING AND LOADING	G
	ALTERNATIVE FROM P29 INTO AND RETURN.	HARRY MILLER ROAD, SUBWAY ROAD, ALB	ERT STREET ALONG ALEXANDRA STREET, INTO THE TAXI RANK, OFFLOADING, LOADI	NG
12.17	2202EN2202EN0	0050210 - SOBABILI TO ESCOURT		
	EMTSHEZI HIGH	SCHOOL, SHAYAMOYA, NEWLANDS, LOCH	B D1241, LEFT INTO P29 NTABAMHLOPHE ROAD LOADING AND OFFLOADING. PASS BLOY, WEMBEZI INTO MARTIN ROAD, HELLET O ALEXANDRA STREET INTO THE TAXI RANK AND RETURN ALONG THE FORWARD RC	OUTE
	ALTRERANTIVE	ROUTE		
	FROM P29 INTO RETURN.	HARRY MILLER ROAD, SUBWAY ROAD, ALB	ERT STREET, PHILLIP STREET ALONG ALEXANDRA STREET INTO THE TAXI RANK AND	
	SETTING DOWN	AND PICKING UP PASSENGERS:		
	STREET INTO 1 2.NARROWTEX I	NTO LOSKOP ROAD. O BROOMCLIFFE ROAD. O BANK ROAD.	) ALEXANDRA	
12.18	FROM APPROVE WAY. UP TO WE		TURN LEFT INTO P29 NTABAMHLOPHE ROAD LOADING AND OFFLOADING ALONG TH I ROAD, HELLET ROAD, RICHMOND ROAD, CONNOR STREET ,TURN INTO ALEXANDRA RD ROUTE IN REVERSE.	
12.19	FROM APPROVE STREET, LEFT IN ROAD, PROCEEI REVERSE ROUT ALTERNATIVE B FROM KHWEZI U STRAIGHT TILL I	ITO ALBERT STREET DROP/PICK ALONG LE D STRAIGHT THEN RIGHT UNNAMED ROAD ES TO ESTCOURT TAXI RANK. ACKWARD ROUTE: INNMAED ROADS WITH PASSENGERS INTO	ERS TURN RIGHT INTO ALEXANDRA STREET CROSSING ROBOTS TURN RIGHT PATEF FT LORNE STREET CROSSING THE BRIDGE DROP/PICK PROCEED, TURN LEFT KEMPS O KHWEZI DROPPING OFF PASSENGERS AND PICKING UP PASSENGERS ALONG RO LEFT KEMPS ROAD, TURN RIGHT R103 CROSSING THE BRIDGE BECOMES LORNE STR BHT PHILIP STREET THEN RIGHT INTO APPROVED TAXI RANK IN ESTCOURT	S AD IN

		<b>transport</b> Department: Transport Province of KwaZulu-Natal		GAZETTE LGKZNG47-2023-FEB REGION: ALL
1)	Application Nun	nber: APP0151020	2)	Gazette Number: LGKZNG47-2023-FEB
- /	Applicant: NT M ID NO. 49052054 Association: ES		4)	Applicant Address: P.O BOX 723 ESTCOURT 3310
	Existing Licence ID NO. NOT APP	e Holder: NOT APPLICABLE PLICABLE	6)	Existing Licence Holder Address: NOT APPLICABLE
7)	Type of applicat	ion: NEW OPERATING LICENCE	8)	Operating Licence Number: NOTAVAILABLE
1	Vehicle Type: M		10)	1 X 15 (SEATED) + 0 (STANDING)
	Region: UTHUK		10)	
, 12.1	2202EK2202EN0	0050211 - WEMBEZI TO ESCOURT		
	Q. DEPO, FIVE F OFFLOADING TU STREET INTO TA	IOOM, NKWEZELA, TURN LEFT TO LOCKSLOY, NEWLANDS, JRN RIGHT INTO P29 NTABAMHLOPHE ROAD INTO MARTIN I AXI RANK, OFFLOADING AND LOADING AND RETURN ALON(	LOADIN ROAD, H	AND WEMBEZI RANK, INTO LONGHOMES, MAHHASHINI, KHWEZI, V. G AND OFFLOADING AND TURN INTO C SECTION LOADING AND IELLET ROAD, CONNOR STREET AND TURN LEFT INTO ALEXANDRA DRWARD ROUTE IN REVERSE.
	ALTERNATIVE R	OUTE		
		XAMHLOPHE ROAD, INTO HARRY MILLER ROAD, SUBWAY RO REET INTO TAXI RANK. OFFLOADING, LOADING AND RETUR		
	SETTING DOWN	AND PICKING UP PASSENGERS:		
	2. NARROWTEX		STREET	INTO TAXI RANK.
12.2	2202EN2202DR1	0050199 - HLATHIKHULU TO MOOI RIVER		
		FROM HLATHIKHULU TAXI RANK, INTO P169, PROCEED TO P1-7, INTO K. P. X. 0088 MOOI RIVER TAXI RANK AND RETURN ALONG THE FORWARD ROUTE IN REVERSE.		
12.3	2202EN2202EN00050177 - CHARTER: FROM ESTCOURT TAXI RANK TO POINT WITHIN THE PROVINCE KZN ONLY. NO PICKING OR SETTING DOWN OF PASSENGERS EN ROUTE.			
12.4	2202EN2202EN00050181 - CORNFIELDS TO ESCOURT FROM APPROVED TAXI RANK IN CORNFIELDS ALONG D489 LEFT INTO R74, LEFT INTO R103, INTO LORNE STREET, INTO HARDING STREET, INTO ALEXANDRA STREET TO APPROVED TAXI RANK IN ALEXANDRA STREET AND RETURN ALONG THE FORWARD ROUTE IN REVERSE (SUBJECT TO RESTRICTION NUMBER 5, PICKING UP AND SETTING DOWN ENROUTE).			
	ALTERNATIVE ROUTE. FROM APPROVED TAXI RANK IN FRERE, TURN RIGHT INTO R103, INTO LORNE STREET, INTO HARDING STREET, TURN INTO ALEXANDRA STREET INTO APPROVED TAXI RANK IN ALEXANDRA STREET AND RETURN ALONG FORWARD ROUTE IN REVERSE. SETTING DOWN AND PICKING UP PASSENGERS. 1. BACON FACTORY ROAD R103 INTO CONNOR STREET INTO ALEXANDRA STREET INTO TAXI RANK. 2. NARROWTEX INTO LOSKOP ROAD. 3. MASONITE INTO BROOMCLIFFE ROAD. 4. MASONITE INTO BANK ROAD.			
12.5	2202EN2202EN00050182 - DUTCH GOODHOME - ESTCOURT FROM APPROVED TAXI RANK IN D1246, DUTCH GOODHOME TURN RIGHT TO P29 LOADING TOWARDS ESCOURT PASS UMTSHEZI HIGH SCHOOL, PROCEED ALONG P29 OFFLOADING, PASS SHAYAMOYA, NEWLANDS, LOCKSLOY, WEMBEZI TOWNSHIP ALONG P29 INTO MARTIN ROAD, HELLET ROAD, RICHMOND ROAD, CONNOR STREET, TURN LEFT TO ALEXANDRA STREET INTO TAXI RANK OFFLOAD AND LOAD AND RETURN ALONG FORWARD ROUTE IN REVERSE.			
	ALTERNATIVE R FROM P29 INTO	OUTE HARRY MILLER ROAD, ALBERT STREET, INTO PHILLIP STRI		D ALONG ALEXANDRA STREET, INTO TAXI RANK.
12.6	FROM APPROVE STREET, INTO A	LEXANDRA STREET, INTO ALEXANDRA STREET TAXI RANK		IMOND ROAD, LEFT INTO ALBERT STREET, RIGHT INTO PHILLIP TURN ALONG THE FORWARD ROUTE IN REVERSE.
12.7	2202EN2202EN00050184 - ESIGODLWENI TO ESTCOURT FROM APPROVED TAXI RANK IN ESIGODLWENI, INTO R17, INTO AND ALONG R103, INTO LORNE STREET, INTO HARDING STREET, INTO ALEXANDRA STREET, INTO ALEXANDRA TAXI RANK AND RETURN ALONG FORWARD ROUTE IN REVERSE.			

		<b>transport</b> Department: Transport	GAZETTE LGKZNG47-2023-FEB			
	AND SHOWE	Province of KwaZulu-Natal	REGION: ALL			
12.8	2202EN2202EN	00050198 - HLATHIKHULU TO ESCOURT				
	POLICE STATIC	ON, TURN TO P29 LOADING ALONG THE ROUTE	TO P391, ALONG D1240, PROCEED ALONG P28-9 VIA NHLALAKAHLE NTABAMHLOPHE UP DUTCH GOODHOME, OFFLOADING ONLY ALONG P29 INTO MARTIN ROAD, HELLET ILEXANDRA STREET INTO TAXI RANK ESCOURT AND RETURN ALONG FORWARD ROUTE			
		/ED TAXI RANK IN HLATHIKHULU P170, INTO R1( TREET RANK ESCOURT, DIRECT AND RETURN .	03, INTO DRUMMOND ROAD, INTO ALBERT STREET INTO HARDING STREET, INTO			
	FROM APPROV	/ED TAXI RANK IN HLATHIKHULU P171 INTO R10 NDRA STREET INTO TAXI RANK ESCOURT AND	3, INTO P29, HARRY MILLER ROAD, SUBWAY ROAD, ALBERT STREET, PHILLIP STREET, RETURN.			
	FROM APPROV		P379, PASSING KWADLAMINI, KWANDABA, JOIN P29, PROCEED TO HARRY MILLER T, ALEXANDRA STREET, INTO TAXI RANK ESCOURT. OFFLOADING, LOADING AND			
	SETTING DOW	N AND PICKING UP PASSENGERS:				
	2. NARROWTE 3. MASONITE I	TORY ROAD R103 INTO CONNOR STREET INTO X INTO LOSKOP ROAD; VTO BROOMCLIFFE ROAD; NTO BANK ROAD; AND D BANK ROAD.	ALEXANDRA STREET INTO TAXI RANK.			
12.9	2202EN2202EN	00050200 - ESCOURT TO HOSPITAL.				
			, LEFT INTO ALBERT STREET, RIGHT INTO DRUMMOND ROAD, INTO LORNE STREET NTO LORNE STREET, INTO HARDING STREET, INTO ALEXANDRA STREET INTO THE TAXI			
	OR					
		I RANK INTO ALEXANDRA STREET, LEFT INTO H UTE IN REVERSE.	ARDING STREET, INTO THE R103 AND PROCEED TO COLITA AND RETURN ALONG THE			
12.10	2202EN2202EN	00050201 - ESCOURT HOSTEL TO ESCOURT				
	DRUMMOND R		T INTO HARDING STREET, LEFT INTO ALBERT STREET, INTO EXTENSION ROAD, INTO FT INTO KEMPS ROAD AND PROCEED TO THE HOSTEL TAXI RANK AND RETURN ALONG			
12.11	FROM APPROV	HE ROAD, OFFLOADING ONLY, PASS SHAYAMO	DING AND OFFLOADING INTO EMTSHEZI HIGH SCHOOL AND TURN RIGHT INTO P29 YA, NEWLANDS, LOCKSLOY AND WEMBEZI, INTO MARTIN ROAD, HELLET ROAD, NDRA STREET INTO TAXI RANK AND RETURN THE FORWARD ROUTE IN REVERSE.			
		D HARRY MILLER ROAD, SUBWAY ROAD, ALBEF LOADING AND RETURN.	RT STREET, PHILLIP STREET, ALONG ALEXANDRA STREET INTO TAXI RANK			
		D HARRY MILLER ROAD, SUBWAY ROAD, ALBEF LOADING AND RETURN.	RT STREET, PHILLIP STREET, ALONG ALEXANDRA STREET INTO TAXI RANK			
12.12	FROM MHUBHE AND TURN RIG TURN LEFT INT FROM MHUBHE	HT INTO P29 NTABAMHLOPHE ROAD, OFFLOAD TO ALEXANDRA STREET INTO TAXI RANK AND F ENI ALONG P17, DALTON, LOADING AND OFFLO	DADING ALONG THE WAY. PASS GREYSTONE, HILTON FARM, WEMBEZI OFFLOADING ING, INTO MARTIN ROAD, HELLET ROAD, RICHMOND ROAD, CONNOR STREET, AND IETURN ALONG THE FORWARD ROUTE IN REVERSE. ADING ALONG THE WAY, PASS GREYSTONE, BLUE HAZE, INTO P29 NTABAMHLOPHE AND TURN LEFT INTO ALEXANDRA STREET, INTO TAXI RANK, OFFLOADING, LOADING			
		D HARRY MILLER ROAD, RIGHT INTO SUBWAY F THE TAXI RANK AND RETURN.	ROAD, RIGHT INTO ALBERT STREET, LEFT INTO PHILLIP STREET, INTO ALEXANDRA			
	FROM P29. INT AND RETURN.	O HARY MILLER ROAD, INTO SUBWAY ROAD, IN	TO ALBERT STREET INTO PHILLIPS STREET INTO ALEXANDRA STREET INTO TAXI RANK			
12.13		2202EN2202EN00050205 - MDWEBU TO ESCOURT				
	LOCHSLOY, WI		1382, LEFT INTO P29, PASS EMTSHEZI HIGH SCHOOL, SHAYAMOYA, NEWLANDS, CHMOND ROAD, CONNOR STREET, LEFT INTO ALEXANDRA STREET, INTO TAXI RANK			
12.14	2202EN2202EN	00050206 - PHAPHAKHULU TO ESCOURT				
FROM APPROVED TAXI RANK IN PHAPHAKHULU, INTO SAGITTARIUS AVENUE, PHAPHAKHULU INTO R74, WEENEN ROAD AND LEFT TO ESIGODLY LOADING AND OFFLOADING AND TURN RIGHT INTO R74, INTO R103, INTO LORNE STREET, INTO HARDING STREET AND TURN RIGHT INTO ALEXANDRA STREET INTO THE TAXI RANK, OFFLOADING, LOADING AND RETURN ALONG THE FORWARD ROUTE IN REVERSE.		R103, INTO LORNE STREET, INTO HARDING STREET AND TURN RIGHT INTO				

		transport	GAZETTE
22		Department:	LGKZNG47-2023-FEB
		Transport	
10	SAUL SAUL	Province of KwaZulu-Natal	REGION: ALL
12.15	2202EN2202EN0	00050207 - SHAYAMOYA TO ESCOURT.	
	LOADING AND C	OFFLOADING, PASS SHAYAMOYA, NEWLA	BOSHI, INTO SHAYAMOYA A, INTO SHAYAMOYA B , RIGHT INTO P29, NTABAMHLOPHE ROAD, NDS, LOCHSLOY, WEMBEZI, OFFLOADING ONLY, D, CONNOR STREET, INTO ALEXANDRA STREET INTO THE TAXI RANK. OFFLOADING, REVERSE.
	ALTERNATIVE R	OUTE	
		HARRY MILLER ROAD, SUBWAY ROAD, A THE FORWARD ROUTE IN REVERSE.	BERT STREET, ALONG ALEXANDRA STREET INTO THE TAXI RANK AND
	SETTING DOWN	AND PICKING UP PASSENGERS:	
	STREET INTO 1		ITO ALEXANDRA
12.16	2.16 2202EN2202EN00050208 - ESTCOURT TO ESTCOURT FROM APPROVED TAXI RANK IN MVUNDLWENI KWANDABA, MHLUNGWINI SCHOOL, A 1416, LOADING AND OFFLOADING INTO EMTSHEZI HIG SCHOOL, INTO P29, NTABAMHLOPHE ROAD, OFFLOADING ONLY PASS SHAYAMOYA, NEWLANDS, LOCKSLOY, WEMBEZI INTO A MARTIN RO/ HELLET ROAD, RICHMOND ROAD, CONNOR STREET AND TURN LEFT INTO ALEXANDRA STREET INTO THE TAXI RANK, OFFLOADING AND LO AND RETURN ALONG THE FORWARD ROUTE IN REVERSE.		G ONLY PASS SHAYAMOYA, NEWLANDS, LOCKSLOY, WEMBEZI INTO A MARTIN ROAD, TURN LEFT INTO ALEXANDRA STREET INTO THE TAXI RANK, OFFLOADING AND LOADING
	ALTERNATIVE FROM P29 INTO AND RETURN.	HARRY MILLER ROAD, SUBWAY ROAD, A	BERT STREET ALONG ALEXANDRA STREET, INTO THE TAXI RANK, OFFLOADING, LOADING
12.17	2202EN2202EN0	00050210 - SOBABILI TO ESCOURT	
	EMTSHEZI HIGH	SCHOOL, SHAYAMOYA, NEWLANDS, LOC	NG D1241, LEFT INTO P29 NTABAMHLOPHE ROAD LOADING AND OFFLOADING. PASS HSLOY, WEMBEZI INTO MARTIN ROAD, HELLET NTO ALEXANDRA STREET INTO THE TAXI RANK AND RETURN ALONG THE FORWARD ROUTE
	ALTRERANTIVE	ROUTE	
	FROM P29 INTO RETURN.	HARRY MILLER ROAD, SUBWAY ROAD, A	BERT STREET, PHILLIP STREET ALONG ALEXANDRA STREET INTO THE TAXI RANK AND
	SETTING DOWN	AND PICKING UP PASSENGERS:	
	STREET INTO 2.NARROWTEX	INTO LOSKOP ROAD. FO BROOMCLIFFE ROAD.	ITO ALEXANDRA
	5.MOSAIC INTO		
12.18	FROM APPROVE WAY. UP TO WE		ND TURN LEFT INTO P29 NTABAMHLOPHE ROAD LOADING AND OFFLOADING ALONG THE TIN ROAD, HELLET ROAD, RICHMOND ROAD, CONNOR STREET ,TURN INTO ALEXANDRA VARD ROUTE IN REVERSE.
12.19	FROM APPROVE STREET, LEFT II ROAD, PROCEE REVERSE ROUT ALTERNATIVE B FROM KHWEZI U STRAIGHT TILL	NTO ALBERT STREET DROP/PICK ALONG D STRAIGHT THEN RIGHT UNNAMED ROA TES TO ESTCOURT TAXI RANK. JACKWARD ROUTE: JNNMAED ROADS WITH PASSENGERS IN HARDING STREET LEFT ALBERT STREET	NGERS TURN RIGHT INTO ALEXANDRA STREET CROSSING ROBOTS TURN RIGHT PATERSON LEFT LORNE STREET CROSSING THE BRIDGE DROP/PICK PROCEED, TURN LEFT KEMPS D TO KHWEZI DROPPING OFF PASSENGERS AND PICKING UP PASSENGERS ALONG ROAD IN O LEFT KEMPS ROAD, TURN RIGHT R103 CROSSING THE BRIDGE BECOMES LORNE STREET RIGHT PHILIP STREET THEN RIGHT INTO APPROVED TAXI RANK IN ESTCOURT
	DROPPING/PICk	KING PASSENGERS.	

		transport		GAZETTE
0		Department:		LGKZNG47-2023-FEB
4		Transport Province of KwaZulu-Natal		REGION: ALL
- /	••	nber: APP0151022	2)	Gazette Number: LGKZNG47-2023-FEB
- /	Applicant: MV N ID NO. 71032453	53086	4)	Applicant Address: P.O BOX 66870
	Association: ES	TCOURT DISTRICT TAXI ASSOCIATION		ESTCOURT 3310
	Existing Licence ID NO. NOT APP	B <b>Holder:</b> NOT APPLICABLE LICABLE	6)	Existing Licence Holder Address: NOT APPLICABLE
7)	Type of applicat	ion: NEW OPERATING LICENCE	8)	Operating Licence Number: NOTAVAILABLE
	Vehicle Type: M		10)	1 X 15 (SEATED) + 0 (STANDING)
,	Region: UTHUK		0	
12.1		0050211 - WEMBEZI TO ESCOURT		
	Q. DEPO, FIVE R OFFLOADING TU	OOM, NKWEZELA, TURN LEFT TO LOCKSLOY, NEWLANDS,	LOADING ROAD, H	NND WEMBEZI RANK, INTO LONGHOMES, MAHHASHINI, KHWEZI, V. 3 AND OFFLOADING AND TURN INTO C SECTION LOADING AND ELLET ROAD, CONNOR STREET AND TURN LEFT INTO ALEXANDRA WWARD ROUTE IN REVERSE.
	ALTERNATIVE R	OUTE		
		AMHLOPHE ROAD, INTO HARRY MILLER ROAD, SUBWAY R REET INTO TAXI RANK. OFFLOADING, LOADING AND RETUF		
	SETTING DOWN	AND PICKING UP PASSENGERS:		
	2. NARROWTEX		STREET	INTO TAXI RANK.
12.2	2202EN2202DR1	0050199 - HLATHIKHULU TO MOOI RIVER		
	FROM HLATHIKHULU TAXI RANK, INTO P169, PROCEED TO P1-7, INTO K. P. X. 0088 MOOI RIVER TAXI RANK AND RETURN ALONG THE FORWARD ROUTE IN REVERSE.			
12.3	PASSENGERS E	N ROUTE.	IIHTIW TI	I THE PROVINCE KZN ONLY. NO PICKING OR SETTING DOWN OF
12.4	2202EN2202EN00050181 - CORNFIELDS TO ESCOURT FROM APPROVED TAXI RANK IN CORNFIELDS ALONG D489 LEFT INTO R74, LEFT INTO R103, INTO LORNE STREET, INTO HARDING STREET, INTO ALEXANDRA STREET TO APPROVED TAXI RANK IN ALEXANDRA STREET AND RETURN ALONG THE FORWARD ROUTE IN REVERSE (SUBJECT TO RESTRICTION NUMBER 5, PICKING UP AND SETTING DOWN ENROUTE).			
	ALTERNATIVE ROUTE. FROM APPROVED TAXI RANK IN FRERE, TURN RIGHT INTO R103, INTO LORNE STREET, INTO HARDING STREET, TURN INTO ALEXANDRA STREET INTO APPROVED TAXI RANK IN ALEXANDRA STREET AND RETURN ALONG FORWARD ROUTE IN REVERSE. SETTING DOWN AND PICKING UP PASSENGERS. 1. BACON FACTORY ROAD R103 INTO CONNOR STREET INTO ALEXANDRA STREET INTO TAXI RANK. 2. NARROWTEX INTO LOSKOP ROAD.			
		FO BROOMCLIFFE ROAD. FO BANK ROAD.		
12.5	2202EN2202EN00050182 - DUTCH GOODHOME - ESTCOURT FROM APPROVED TAXI RANK IN D1246, DUTCH GOODHOME TURN RIGHT TO P29 LOADING TOWARDS ESCOURT PASS UMTSHEZI HIGH SCHOOL, PROCEED ALONG P29 OFFLOADING, PASS SHAYAMOYA, NEWLANDS, LOCKSLOY, WEMBEZI TOWNSHIP ALONG P29 INTO MARTIN ROAD, HELLET ROAD, RICHMOND ROAD, CONNOR STREET, TURN LEFT TO ALEXANDRA STREET INTO TAXI RANK OFFLOAD AND LOAD AND RETURN ALONG FORWARD ROUTE IN REVERSE.			
	ALTERNATIVE R FROM P29 INTO	OUTE HARRY MILLER ROAD, ALBERT STREET, INTO PHILLIP STR		) ALONG ALEXANDRA STREET, INTO TAXI RANK.
12.6	FROM APPROVE STREET, INTO A	LEXANDRA STREET, INTO ALEXANDRA STREET TAXI RANK		MOND ROAD, LEFT INTO ALBERT STREET, RIGHT INTO PHILLIP TURN ALONG THE FORWARD ROUTE IN REVERSE.
12.7	2202EN2202EN00050184 - ESIGODLWENI TO ESTCOURT FROM APPROVED TAXI RANK IN ESIGODLWENI, INTO R17, INTO AND ALONG R103, INTO LORNE STREET, INTO HARDING STREET, INTO ALEXANDRA STREET, INTO ALEXANDRA TAXI RANK AND RETURN ALONG FORWARD ROUTE IN REVERSE.			

		transport		~ A 7FTTF
2		transport		GAZETTE
25		Department: Transport		LGKZNG47-2023-FEB
	And And And	Province of KwaZulu-Natal		REGION: ALL
12.8	2202EN2202EN	00050198 - HLATHIKHULU TO ESCOURT		
			26, INTO P391, ALONG D1240, PROCEED ALON	G P28-9 VIA NHI AI AKAHI E NTABAMHI OPHE
	POLICE STATIO	N, TURN TO P29 LOADING ALONG THE RC	UTE UP DUTCH GOODHOME, OFFLOADING ON	
	FROM APPROV	ED TAXI RANK IN HLATHIKHULU P170, INT REET RANK ESCOURT, DIRECT AND RETU	O R103, INTO DRUMMOND ROAD, INTO ALBER JRN .	STREET INTO HARDING STREET, INTO
	FROM APPROVI	ED TAXI RANK IN HLATHIKHULU P171 INTO IDRA STREET INTO TAXI RANK ESCOURT	) R103, INTO P29, HARRY MILLER ROAD, SUBW AND RETURN.	YAY ROAD, ALBERT STREET, PHILLIP STREET,
	FROM APPROVI		JOIN P379, PASSING KWADLAMINI, KWANDAB/ IREET, ALEXANDRA STREET, INTO TAXI RANK	
	SETTING DOWN	AND PICKING UP PASSENGERS:		
	2. NARROWTEX 3. MASONITE IN	(INTO LOSKOP ROAD; ITO BROOMCLIFFE ROAD; ITO BANK ROAD; AND	NTO ALEXANDRA STREET INTO TAXI RANK.	
12.9		00050200 - ESCOURT TO HOSPITAL.		
			REET, LEFT INTO ALBERT STREET, RIGHT INTO 03, INTO LORNE STREET, INTO HARDING STRI	D DRUMMOND ROAD, INTO LORNE STREET EET, INTO ALEXANDRA STREET INTO THE TAXI
	OR			
		RANK INTO ALEXANDRA STREET, LEFT IN ITE IN REVERSE.	ITO HARDING STREET, INTO THE R103 AND PR	OCEED TO COLITA AND RETURN ALONG THE
12.10		00050201 - ESCOURT HOSTEL TO ESCOUF	RT	
	DRUMMOND RC		RIGHT INTO HARDING STREET, LEFT INTO ALB 13, LEFT INTO KEMPS ROAD AND PROCEED TO	ERT STREET, INTO EXTENSION ROAD, INTO THE HOSTEL TAXI RANK AND RETURN ALONG
12.11	FROM APPROVI NTABAMHLOPH	IE ROAD, OFFLOADING ONLY, PASS SHAY	LOADING AND OFFLOADING INTO EMTSHEZI I AMOYA, NEWLANDS, LOCKSLOY AND WEMBEZ LEXANDRA STREET INTO TAXI RANK AND RETI	ZI, INTO MARTIN ROAD, HELLET ROAD,
		) HARRY MILLER ROAD, SUBWAY ROAD, A OADING AND RETURN.	LBERT STREET, PHILLIP STREET, ALONG ALE)	KANDRA STREET INTO TAXI RANK
		HARRY MILLER ROAD, SUBWAY ROAD, A OADING AND RETURN.	LBERT STREET, PHILLIP STREET, ALONG ALE	KANDRA STREET INTO TAXI RANK
12.12	FROM MHUBHE AND TURN RIGH TURN LEFT INTO FROM MHUBHE	HT INTO P29 NTABAMHLOPHE ROAD, OFFI O ALEXANDRA STREET INTO TAXI RANK A NI ALONG P17, DALTON, LOADING AND OI	DFFLOADING ALONG THE WAY. PASS GREYST LOADING, INTO MARTIN ROAD, HELLET ROAD, IND RETURN ALONG THE FORWARD ROUTE IN FFLOADING ALONG THE WAY, PASS GREYSTO IEET, AND TURN LEFT INTO ALEXANDRA STRE	RICHMOND ROAD, CONNOR STREET, AND REVERSE. NE, BLUE HAZE, INTO P29 NTABAMHLOPHE
	FROM P29 INTO STREET, INTO T	HARRY MILLER ROAD, RIGHT INTO SUBV THE TAXI RANK AND RETURN.	VAY ROAD, RIGHT INTO ALBERT STREET, LEFT	INTO PHILLIP STREET, INTO ALEXANDRA
	FROM P29. INTO AND RETURN.	D HARY MILLER ROAD, INTO SUBWAY ROA	AD,INTO ALBERT STREET INTO PHILLIPS STRE	ET INTO ALEXANDRA STREET INTO TAXI RANK
12.13		00050205 - MDWEBU TO ESCOURT		
	LOCHSLOY, WE		NG D1382, LEFT INTO P29, PASS EMTSHEZI HIC D, RICHMOND ROAD, CONNOR STREET, LEFT I	
12.14	2202EN2202EN0	00050206 - PHAPHAKHULU TO ESCOURT		
	LOADING AND C	OFFLOADING AND TURN RIGHT INTO R74,	GITTARIUS AVENUE, PHAPHAKHULU INTO R74 INTO R103, INTO LORNE STREET, INTO HARDII , LOADING AND RETURN ALONG THE FORWAF	

		<b>transport</b> Department: Transport Province of KwaZulu-Natal	GAZETTE LGKZNG47-2023-FEB REGION: ALL	
12.15	2202EN2202EN0	00050207 - SHAYAMOYA TO ESCOURT.		
	LOADING AND C	OFFLOADING, PASS SHAYAMOYA, NEWLANDS	CONNOR STREET, INTO ALEXANDRA STREET INTO THE TAXI RANK. OFFLOADING,	
	ALTERNATIVE R	IOUTE		
		HARRY MILLER ROAD, SUBWAY ROAD, ALBEI THE FORWARD ROUTE IN REVERSE.	RT STREET, ALONG ALEXANDRA STREET INTO THE TAXI RANK AND	
	SETTING DOWN	I AND PICKING UP PASSENGERS:		
	STREET INTO 1 2.NARROWTEX	INTO LOSKOP ROAD. FO BROOMCLIFFE ROAD. FO BANK ROAD.	ALEXANDRA	
12.16				
	ALTERNATIVE FROM P29 INTO AND RETURN.	HARRY MILLER ROAD, SUBWAY ROAD, ALBEI	RT STREET ALONG ALEXANDRA STREET, INTO THE TAXI RANK, OFFLOADING, LOADING	
12.17	2202EN2202EN0	00050210 - SOBABILI TO ESCOURT		
	FROM APPROVED TAXI RANK IN SOBABILI, INTO AND ALONG D1241, LEFT INTO P29 NTABAMHLOPHE ROAD LOADING AND OFFLOADING. PASS EMTSHEZI HIGH SCHOOL, SHAYAMOYA, NEWLANDS, LOCHSLOY, WEMBEZI INTO MARTIN ROAD, HELLET ROAD, RICHMOND ROAD, CONNOR STREET, TURN LEFT INTO ALEXANDRA STREET INTO THE TAXI RANK AND RETURN ALONG THE FORWARD ROL IN REVERSE.		OY, WEMBEZI INTO MARTIN ROAD, HELLET	
	ALTRERANTIVE	ROUTE		
	FROM P29 INTO RETURN.	HARRY MILLER ROAD, SUBWAY ROAD, ALBEI	RT STREET, PHILLIP STREET ALONG ALEXANDRA STREET INTO THE TAXI RANK AND	
	SETTING DOWN	I AND PICKING UP PASSENGERS:		
	STREET INTO 1 2.NARROWTEX	INTO LOSKOP ROAD. FO BROOMCLIFFE ROAD. FO BANK ROAD.	ALEXANDRA	
12.18	2202EN2202EN0	00050216 - ESTCOURT TO FORDEVILLE.		
	AVENUE, STRAI	GHT TO 8TH AVENUE, LEFT TO 9TH AVENUE, I	STREET, LEFT BOUGINVILLEA AND TURN RIGHT INTO 1ST AVENUE STRAIGHT TO 5TH LEFT TO 6TH AVENUE, RIGHT TO 4TH AVENUE, LEFT TO 3RD AVENUE STREET, LEFT TO HIBISCUS AVENUES, LEFT INTO CANNA AVENUE, PASS THE FORDEVILLE HALL TO DRWARD ROUTE IN REVERSE	
12.19	FROM APPROVE WAY. UP TO WE STREET INTO TA	MBEZI, PROCEED ALONG P29, INTO MARTIN AXI RANK AND RETURN ALONG THE FORWAR	TURN LEFT INTO P29 NTABAMHLOPHE ROAD LOADING AND OFFLOADING ALONG THE ROAD, HELLET ROAD, RICHMOND ROAD, CONNOR STREET ,TURN INTO ALEXANDRA D ROUTE IN REVERSE.	
12.20	FROM APPROVE STREET, LEFT IN ROAD, PROCEE REVERSE ROUT ALTERNATIVE B FROM KHWEZI U STRAIGHT TILL	NTO ALBERT STREET DROP/PICK ALONG LEF D STRAIGHT THEN RIGHT UNNAMED ROAD TO FES TO ESTCOURT TAXI RANK. JACKWARD ROUTE: JNNMAED ROADS WITH PASSENGERS INTO L	RS TURN RIGHT INTO ALEXANDRA STREET CROSSING ROBOTS TURN RIGHT PATERSON I LORNE STREET CROSSING THE BRIDGE DROP/PICK PROCEED, TURN LEFT KEMPS O KHWEZI DROPPING OFF PASSENGERS AND PICKING UP PASSENGERS ALONG ROAD IN EFT KEMPS ROAD, TURN RIGHT R103 CROSSING THE BRIDGE BECOMES LORNE STREET IT PHILIP STREET THEN RIGHT INTO APPROVED TAXI RANK IN ESTCOURT	

		transport		CAZETTE
235		Department:		GAZETTE
		Transport		LGKZNG47-2023-FEB
	Andrewe SAUL	Province of KwaZulu-Natal		REGION: ALL
1)	Application Num	<b>ber:</b> APP0151024	2)	Gazette Number: LGKZNG47-2023-FEB
	Applicant: N ND D NO. 85121861		4)	Applicant Address: P O BOX 260
		TCOURT DISTRICT TAXI ASSOCIATION		ESTCOURT KWAZULU-NATAL
				3310
	Existing Licence D NO. NOT APP	• Holder: NOT APPLICABLE ·LICABLE	6)	Existing Licence Holder Address: NOT APPLICABLE
7) -	Type of applicat	ion: NEW OPERATING LICENCE	8)	Operating Licence Number: NOTAVAILABLE
9)	Vehicle Type: M	INIBUS	10)	1 X 15 (SEATED) + 0 (STANDING)
-	Region: UTHUK			
12.1		0050211 - WEMBEZI TO ESCOURT		
	FROM APPROVED TAXI RANK IN WEMBEZI TO APPROVED TAXI RANK IN ESCOURT AND WEMBEZI RANK, INTO LONGHOMES, MAHHASHINI, KHWEZI, V. Q. DEPO, FIVE ROOM, NKWEZELA, TURN LEFT TO LOCKSLOY, NEWLANDS, LOADING AND OFFLOADING AND TURN INTO C SECTION LOADING AND OFFLOADING TURN RIGHT INTO P29 NTABAMHLOPHE ROAD INTO MARTIN ROAD, HELLET ROAD, CONNOR STREET AND TURN LEFT INTO ALEXANDRA STREET INTO TAXI RANK, OFFLOADING AND LOADING AND RETURN ALONG THE FORWARD ROUTE IN REVERSE.			
	ALTERNATIVE R	OUTE		
		AMHLOPHE ROAD, INTO HARRY MILLER ROAD, SU REET INTO TAXI RANK. OFFLOADING, LOADING AN		BERT STREET, PHILLIP STREET, AND TURN RIGHT INTO ORWARD ROUTE IN REVERSE.
	SETTING DOWN	AND PICKING UP PASSENGERS:		
	1. BACON FACTORY ROAD R103 INTO CONNOR STREET INTO ALEXANDRA STREET INTO TAXI RANK. 2. NARROWTEX INTO LOSKOP ROAD. 3. MASONITE INTO BROOMCLIFFE ROAD. 4. MASONITE INTO BANK ROAD. 5. MOSAIC INTO BANK ROAD.			INTO TAXI RANK.
12.2	2202EN2202DR1	0050199 - HLATHIKHULU TO MOOI RIVER		
	ROUTE IN REVE	RSE.	NTO K. P. X. 0088 I	MOOI RIVER TAXI RANK AND RETURN ALONG THE FORWARD
12.3	FROM APPROVE		TREET AND RETU	ITO R103, INTO LORNE STREET, INTO HARDING STREET, INTO RN ALONG THE FORWARD ROUTE IN REVERSE (SUBJECT TO
	APPROVED TAX		ING FORWARD RC	
	2. NARROWTEX	INTO LOSKOP ROAD. TO BROOMCLIFFE ROAD. TO BANK ROAD.		
12.4	FROM APPROVE PROCEED ALON	G P29 OFFLOADING, PASS SHAYAMOYA, NEWLAN ND ROAD, CONNOR STREET, TURN LEFT TO ALEX.	DS, LOCKSLOY, V	DADING TOWARDS ESCOURT PASS UMTSHEZI HIGH SCHOOL, WEMBEZI TOWNSHIP ALONG P29 INTO MARTIN ROAD, HELLET VITO TAXI RANK OFFLOAD AND LOAD AND RETURN ALONG
	ALTERNATIVE R FROM P29 INTO	OUTE HARRY MILLER ROAD, ALBERT STREET, INTO PHI	ILLIP STREET ANI	D ALONG ALEXANDRA STREET, INTO TAXI RANK.
12.5	FROM APPROVE			IMOND ROAD, LEFT INTO ALBERT STREET, RIGHT INTO PHILLIP TURN ALONG THE FORWARD ROUTE IN REVERSE.
12.6	FROM APPROVE	0050184 - ESIGODLWENI TO ESTCOURT ED TAXI RANK IN ESIGODLWENI, INTO R17, INTO A LEXANDRA TAXI RANK AND RETURN ALONG FORV		INTO LORNE STREET, INTO HARDING STREET, INTO ALEXANDRA REVERSE.
12.7	2202EN2202EN00	0050197 - GCINUSIZI TO ESCOURT		
	SCHOOL, PROCE			AND OFFLOADING TOWARDS ESCOURT PASS MTSHEZI HIGH NNOR STREET, LEFT INTO ALEXANDRA STREET, INTO TAXI RANK
	ALTERNATIVE R	OUTE.		
		INTO HARRY MILLER ROAD, RIGHT INTO SUBWAY NK AND RETURN ALONG FORWARD ROTE IN REV		TO ALBERT STREET, LEFT INTO PHILLIP STREET INTO ALEXANDRA
	SETTING DOWN	AND PICKING UP PASSENGERS:		
	1. BACON FACTORY ROAD R103 INTO CONNOR STREET INTO ALEXANDRA STREET INTO TAXI RANK. 2. NARROWTEX INTO LOSKOP ROAD; 3. MASONITE INTO BROOMCLIFFE ROAD; 4. MOSAIC INTO BANK ROAD.			

		<b>transport</b> Department: Transport <b>Province of KwaZulu-Natal</b>		GAZETTE LGKZNG47-2023-FEB REGION: ALL
12.8	FROM APPROVI POLICE STATIO	N, TURN TO P29 LOADING ALONG THE F	ROUTE UP DUTCH GOODHOME, OFFLOADING	ONG P28-9 VIA NHLALAKAHLE NTABAMHLOPHE 3 ONLY ALONG P29 INTO MARTIN ROAD, HELLET ESCOURT AND RETURN ALONG FORWARD ROUTE
	FROM APPROVI ALEXANDRA ST OR	REET RANK ESCOURT, DIRECT AND RE		
	ALONG ALEXAN	DRA STREET INTO TAXI RANK ESCOUR	T AND RETURN.	UBWAY ROAD, ALBERT STREET, PHILLIP STREET,
				DABA, JOIN P29, PROCEED TO HARRY MILLER ANK ESCOURT. OFFLOADING, LOADING AND
	SETTING DOWN	AND PICKING UP PASSENGERS:		
	2. NARROWTEX 3. MASONITE IN	INTO LOSKOP ROAD; TO BROOMCLIFFE ROAD; TO BANK ROAD; AND	INTO ALEXANDRA STREET INTO TAXI RANK	ς.
12.9	2202EN2202EN0	0050200 - ESCOURT TO HOSPITAL.		
				INTO DRUMMOND ROAD, INTO LORNE STREET STREET, INTO ALEXANDRA STREET INTO THE TAXI
12.10	FORWARD ROU	TE IN REVERSE. 10050201 - ESCOURT HOSTEL TO ESCOU		D PROCEED TO COLITA AND RETURN ALONG THE
12.10	FROM ESCOUR	T TAXI RANK INTO ALEXANDRA STREET	, RIGHT INTO HARDING STREET, LEFT INTO A	ALBERT STREET, INTO EXTENSION ROAD, INTO D TO THE HOSTEL TAXI RANK AND RETURN ALONG
12.11	FROM POST OF RIGHT INTO JAM MOTORS) TO GI SIR FREDERICK AVENUE, TURN TURN RIGHT IN	IMIE DE WAAL AVENUE (DRAKENSVIEW OOD STREET (CHRISTIAN CENTRE), TUP ROAD. TURN TO SYMONDS ROAD, LEF RIGHT INTO CHERRY STREET, TURN RI	) TURN RIGHT INTO NTABAMHLOPHE RÒAD. RI INTO JAMMIE DE WAAL AVENUE, TURN RI T INTO GEORGE SMITH STREET, TURN LEFT GHT INTO ABELIA STREET, TURN, RIGHT INT (ABETH AVENUE, TURN LEFT INTO SUBWAY)	AR) BECOMING ROLLAND HELLET AVENUE, TURN . TURN LEFT INTO BRICKHILL ROAD (GERRY'S IGHT INTO DOVETREE AVENUE, TURN RIGHT TO 'INTO BRICKHILL, TURN LEFT INTO ELIZABETH 'O BRICKHILL ROAD, LEFT INTO BROOM ROAD, ROAD, TURN RIGHT INTO ALBERT STREET, LEFT
12.12	FROM APPROVI NTABAMHLOPH	E ROAD, OFFLOADING ONLY, PASS SHA	YAMOYA, NEWLANDS, LOCKSLOY AND WEN	EZI HIGH SCHOOL AND TURN RIGHT INTO P29 IBEZI, INTO MARTIN ROAD, HELLET ROAD, RETURN THE FORWARD ROUTE IN REVERSE.
		HARRY MILLER ROAD, SUBWAY ROAD, OADING AND RETURN.	ALBERT STREET, PHILLIP STREET, ALONG A	ALEXANDRA STREET INTO TAXI RANK
		HARRY MILLER ROAD, SUBWAY ROAD, OADING AND RETURN.	ALBERT STREET, PHILLIP STREET, ALONG A	ALEXANDRA STREET INTO TAXI RANK
12.13	FROM MHUBHE AND TURN RIGH TURN LEFT INTO FROM MHUBHE	IT INTO P29 NTABAMHLOPHE ROAD, OF D ALEXANDRA STREET INTO TAXI RANK NI ALONG P17, DALTON, LOADING AND (	FLOADING, INTO MARTIN ROAD, HELLET RO AND RETURN ALONG THE FORWARD ROUT DFFLOADING ALONG THE WAY, PASS GREYS	YSTONE, HILTON FARM, WEMBEZI OFFLOADING IAD, RICHMOND ROAD, CONNOR STREET, AND 'E IN REVERSE. STONE, BLUE HAZE, INTO P29 NTABAMHLOPHE TREET, INTO TAXI RANK, OFFLOADING, LOADING
		HARRY MILLER ROAD, RIGHT INTO SUE HE TAXI RANK AND RETURN.	WAY ROAD, RIGHT INTO ALBERT STREET, L	EFT INTO PHILLIP STREET, INTO ALEXANDRA
	FROM P29. INTO AND RETURN.	HARY MILLER ROAD, INTO SUBWAY RO	DAD,INTO ALBERT STREET INTO PHILLIPS ST	TREET INTO ALEXANDRA STREET INTO TAXI RANK
12.14		0050205 - MDWEBU TO ESCOURT		
	LOCHSLOY, WE AND RETURN A	MBEZI, INTO MARTIN ROAD, HELLET RO LONG THE FORWARD IN REVERSE.		I HIGH SCHOOL, SHAYAMOYA, NEWLANDS, EFT INTO ALEXANDRA STREET, INTO TAXI RANK
12.15	FROM APPROVI	OFFLOADING AND TURN RIGHT INTO R74		

		transport	GAZETTE
02		Department:	LGKZNG47-2023-FEB
		Transport	
	State State	Province of KwaZulu-Natal	REGION: ALL
12.16	2202EN2202EN0	0050207 - SHAYAMOYA TO ESCOURT.	
	LOADING AND C	FFLOADING, PASS SHAYAMOYA, NEWLAN	30SHI, INTO SHAYAMOYA A, INTO SHAYAMOYA B , RIGHT INTO P29, NTABAMHLOPHE ROAD, IDS, LOCHSLOY, WEMBEZI, OFFLOADING ONLY, D, CONNOR STREET, INTO ALEXANDRA STREET INTO THE TAXI RANK. OFFLOADING, REVERSE.
	ALTERNATIVE R	OUTE	
		HARRY MILLER ROAD, SUBWAY ROAD, AL THE FORWARD ROUTE IN REVERSE.	BERT STREET, ALONG ALEXANDRA STREET INTO THE TAXI RANK AND
	SETTING DOWN	AND PICKING UP PASSENGERS:	
	STREET INTO 1 2.NARROWTEX	INTO LOSKOP ROAD. TO BROOMCLIFFE ROAD. TO BANK ROAD.	TO ALEXANDRA
12.17	17 2202EN2202EN00050208 - ESTCOURT TO ESTCOURT FROM APPROVED TAXI RANK IN MYUNDLWENI KWANDABA, MHLUNGWINI SCHOOL, A 1416, LOADING AND OFFLOADING INTO EMTSHEZI HIGH SCHOOL, INTO P29, NTABAMHLOPHE ROAD, OFFLOADING ONLY PASS SHAYAMOYA, NEWLANDS, LOCKSLOY, WEMBEZI INTO A MARTIN ROAD, HELLET ROAD, RICHMOND ROAD, CONNOR STREET AND TURN LEFT INTO ALEXANDRA STREET INTO THE TAXI RANK, OFFLOADING AND LOADIN AND RETURN ALONG THE FORWARD ROUTE IN REVERSE.		I ONLY PASS SHAYAMOYA, NEWLANDS, LOCKSLOY, WEMBEZI INTO A MARTIN ROAD, TURN LEFT INTO ALEXANDRA STREET INTO THE TAXI RANK, OFFLOADING AND LOADING
	ALTERNATIVE FROM P29 INTO AND RETURN.	HARRY MILLER ROAD, SUBWAY ROAD, AL	BERT STREET ALONG ALEXANDRA STREET, INTO THE TAXI RANK, OFFLOADING, LOADING
12.18	2202EN2202EN0	0050210 - SOBABILI TO ESCOURT	
	EMTSHEZI HIGH	SCHOOL, SHAYAMOYA, NEWLANDS, LOCI	NG D1241, LEFT INTO P29 NTABAMHLOPHE ROAD LOADING AND OFFLOADING. PASS HSLOY, WEMBEZI INTO MARTIN ROAD, HELLET ITO ALEXANDRA STREET INTO THE TAXI RANK AND RETURN ALONG THE FORWARD ROUTE
	ALTRERANTIVE	ROUTE	
	FROM P29 INTO RETURN.	HARRY MILLER ROAD, SUBWAY ROAD, AL	BERT STREET, PHILLIP STREET ALONG ALEXANDRA STREET INTO THE TAXI RANK AND
	SETTING DOWN	AND PICKING UP PASSENGERS:	
	STREET INTO T 2.NARROWTEX	INTO LOSKOP ROAD. TO BROOMCLIFFE ROAD. TO BANK ROAD.	ro Alexandra
12.19	2202EN2202EN0	0050216 - ESTCOURT TO FORDEVILLE.	
	AVENUE, STRAI	GHT TO 8TH AVENUE, LEFT TO 9TH AVENU	NG STREET, LEFT BOUGINVILLEA AND TURN RIGHT INTO 1ST AVENUE STRAIGHT TO 5TH E, LEFT TO 6TH AVENUE, RIGHT TO 4TH AVENUE, LEFT TO 3RD AVENUE STREET, LEFT ACK TO HIBISCUS AVENUES, LEFT INTO CANNA AVENUE, PASS THE FORDEVILLE HALL TO E FORWARD ROUTE IN REVERSE
12.20	FROM APPROVE WAY. UP TO WE		ID TURN LEFT INTO P29 NTABAMHLOPHE ROAD LOADING AND OFFLOADING ALONG THE IN ROAD, HELLET ROAD, RICHMOND ROAD, CONNOR STREET ,TURN INTO ALEXANDRA ARD ROUTE IN REVERSE.

		transport		GAZETTE
		Department:		LGKZNG47-2023-FEB
R		Transport Province of KwaZulu-Natal		REGION: ALL
1)	Application Nur	nber: APP0151025	2)	Gazette Number: LGKZNG47-2023-FEB
3)	Applicant: SF S ID NO. 8002075		4)	Applicant Address: P.O BOX 1980 ESTCOURT
				3310
	Existing Licenc ID NO. NOT APF	e Holder: NOT APPLICABLE PLICABLE	6)	Existing Licence Holder Address: NOT APPLICABLE
7)	Type of application	tion: NEW OPERATING LICENCE	8)	Operating Licence Number: NOTAVAILABLE
	Vehicle Type: N	IINIBUS	10)	1 X 15 (SEATED) + 0 (STANDING)
11)	Region: UTHUK	ELA		
12.1	2202EK2202EN0	0050211 - WEMBEZI TO ESCOURT		
	FROM APPROVED TAXI RANK IN WEMBEZI TO APPROVED TAXI RANK IN ESCOURT AND WEMBEZI RANK, INTO LONGHOMES, MAHHASHINI, KHWEZI, V. Q. DEPO, FIVE ROOM, NKWEZELA, TURN LEFT TO LOCKSLOY, NEWLANDS, LOADING AND OFFLOADING AND TURN INTO C SECTION LOADING AND OFFLOADING TURN RIGHT INTO P29 NTABAMHLOPHE ROAD INTO MARTIN ROAD, HELLET ROAD, CONNOR STREET AND TURN LEFT INTO ALEXANDR/ STREET INTO TAXI RANK, OFFLOADING AND LOADING AND RETURN ALONG THE FORWARD ROUTE IN REVERSE.			
	ALTERNATIVE F	OUTE		
	ALEXANDRA ST	REET INTO TAXI RANK. OFFLOADING, LOADING AND		BERT STREET, PHILLIP STREET, AND TURN RIGHT INTO ORWARD ROUTE IN REVERSE.
	SETTING DOWN	I AND PICKING UP PASSENGERS:		
	1. BACON FACTORY ROAD R103 INTO CONNOR STREET INTO ALEXANDRA STREET INTO TAXI RANK. 2. NARROWTEX INTO LOSKOP ROAD. 3. MASONITE INTO BROOMCLIFFE ROAD. 4. MASONITE INTO BANK ROAD. 5. MOSAIC INTO BANK ROAD.			
12.2	2202EN2202DR10050199 - HLATHIKHULU TO MOOI RIVER			
	ROUTE IN REVE	RSE.	O K. P. X. 0088 N	1001 RIVER TAXI RANK AND RETURN ALONG THE FORWARD
12.3	FROM APPROVI ALEXANDRA ST		EET AND RETU	TO R103, INTO LORNE STREET, INTO HARDING STREET, INTO RN ALONG THE FORWARD ROUTE IN REVERSE (SUBJECT TO
	APPROVED TAX SETTING DOWN		B FORWARD RC	
	3. MASONITE IN	INTO LOSKOP ROAD. TO BROOMCLIFFE ROAD. TO BANK ROAD. BANK ROAD.		
12.4	FROM APPROVI PROCEED ALON ROAD, RICHMO	NG P29 OFFLOADING, PASS SHAYAMOYA, NEWLANDS	S, LOCKSLOY, V	DADING TOWARDS ESCOURT PASS UMTSHEZI HIGH SCHOOL, VEMBEZI TOWNSHIP ALONG P29 INTO MARTIN ROAD, HELLET ITO TAXI RANK OFFLOAD AND LOAD AND RETURN ALONG
		ROUTE HARRY MILLER ROAD, ALBERT STREET, INTO PHILL	IP STREET AND	ALONG ALEXANDRA STREET INTO TAYI RANK
12.5	2202EN2202EN0 FROM APPROVI	00050183 - ESTCOURT TO MABHALONINI	103, INTO DRUN	MOND ROAD, LEFT INTO ALBERT STREET, RIGHT INTO PHILLIP
12.6	FROM APPROVI	0050184 - ESIGODLWENI TO ESTCOURT ED TAXI RANK IN ESIGODLWENI, INTO R17, INTO AND ALEXANDRA TAXI RANK AND RETURN ALONG FORWA		NTO LORNE STREET, INTO HARDING STREET, INTO ALEXANDRA REVERSE.
12.7	2202EN2202EN0	0050197 - GCINUSIZI TO ESCOURT		
	FROM APPROVED TAXI RANK IN KWA-GCINUSIZI TURN RIGHT INTO P29, LOADING AND OFFLOADING TOWARDS ESCOURT PASS MTSHEZI HIGH SCHOOL, PROCEED ALONG P29 INTO MARTIN ROAD, INTO HELLET ROAD, INTO CONNOR STREET, LEFT INTO ALEXANDRA STREET, INTO TAXI RANK AND RETURN ALONG THE FORWARD ROUTE IN REVERSE.			
	ALTERNATIVE F	ROUTE.		
		INTO HARRY MILLER ROAD, RIGHT INTO SUBWAY RANK AND RETURN ALONG FORWARD ROTE IN REVER		O ALBERT STREET, LEFT INTO PHILLIP STREET INTO ALEXANDRA
	SETTING DOWN	I AND PICKING UP PASSENGERS:		
	2. NARROWTEX	ORY ROAD R103 INTO CONNOR STREET INTO ALEXA INTO LOSKOP ROAD; TO BROOMCLIFFE ROAD; BANK ROAD.	NDRA STREET	INTO TAXI RANK.

		<b>transport</b> Department: Transport Province of KwaZulu-Natal		GAZETTE LGKZNG47-2023-FEB REGION: ALL
12.8	2202EN2202EN0	00050198 - HLATHIKHULU TO ESCOURT		
	POLICE STATIO	N, TURN TO P29 LOADING ALONG THE F	326, INTO P391, ALONG D1240, PROCEED ALONG ROUTE UP DUTCH GOODHOME, OFFLOADING ON INTO ALEXANDRA STREET INTO TAXI RANK ESC	LY ALONG P29 INTO MARTIN ROAD, HELLET
		ED TAXI RANK IN HLATHIKHULU P170, IN REET RANK ESCOURT, DIRECT AND RE	ITO R103, INTO DRUMMOND ROAD, INTO ALBERT TURN .	STREET INTO HARDING STREET, INTO
		ED TAXI RANK IN HLATHIKHULU P171 IN IDRA STREET INTO TAXI RANK ESCOUR	TO R103, INTO P29, HARRY MILLER ROAD, SUBW T AND RETURN.	AY ROAD, ALBERT STREET, PHILLIP STREET,
			8 JOIN P379, PASSING KWADLAMINI, KWANDABA STREET, ALEXANDRA STREET, INTO TAXI RANK	
	SETTING DOWN	AND PICKING UP PASSENGERS:		
	2. NARROWTEX 3. MASONITE IN	INTO LOSKOP ROAD; TO BROOMCLIFFE ROAD; TO BANK ROAD; AND	FINTO ALEXANDRA STREET INTO TAXI RANK.	
12.9	2202EN2202EN0	00050201 - ESCOURT HOSTEL TO ESCOU	JRT	
	DRUMMOND RC	T TAXI RANK INTO ALEXANDRA STREET )AD, LEFT INTO LORNE STREET, INTO R ROUTE IN REVERSE	, RIGHT INTO HARDING STREET, LEFT INTO ALBE 103, LEFT INTO KEMPS ROAD AND PROCEED TO	ERT STREET, INTO EXTENSION ROAD, INTO THE HOSTEL TAXI RANK AND RETURN ALONG
12.10	FROM POST OF RIGHT INTO JAM MOTORS) TO GI SIR FREDERICK AVENUE, TURN TURN RIGHT IN	MMIE DE WAAL AVENUE (DRAKENSVIEW OOD STREET (CHRISTIAN CENTRE), TUI ( ROAD. TURN TO SYMONDS ROAD, LEF RIGHT INTO CHERRY STREET, TURN RI	T, TURN RIGHT INTO RICHMOND ROAD (SPAR) B 1) TURN RIGHT INTO NTABAMHLOPHE ROAD. TUR RN INTO JAMMIE DE WAAL AVENUE, TURN RIGHT T INTO GEORGE SMITH STREET, TURN LEFT INTO GHT INTO ABELIA STREET, TURN, RIGHT INTO BI ZABETH AVENUE, TURN LEFT INTO SUBWAY ROA G THE FORWARD ROUTE IN REVERSE.	IN LEFT INTO BRICKHILL ROAD (GERRY'S I INTO DOVETREE AVENUE, TURN RIGHT TO O BRICKHILL, TURN LEFT INTO ELIZABETH RICKHILL ROAD, LEFT INTO BROOM ROAD,
12.11	FROM APPROVI	E ROAD, OFFLOADING ONLY, PASS SHA	79 LOADING AND OFFLOADING INTO EMTSHEZI H YAMOYA, NEWLANDS, LOCKSLOY AND WEMBEZ ALEXANDRA STREET INTO TAXI RANK AND RETL	I, INTO MARTIN ROAD, HELLET ROAD,
		HARRY MILLER ROAD, SUBWAY ROAD, OADING AND RETURN.	ALBERT STREET, PHILLIP STREET, ALONG ALEX	ANDRA STREET INTO TAXI RANK
	OFFLOADING, L	OADING AND RETURN.	ALBERT STREET, PHILLIP STREET, ALONG ALEX	ANDRA STREET INTO TAXI RANK
12.12	FROM MHUBHE AND TURN RIGH TURN LEFT INTO FROM MHUBHE	HT INTO P29 NTABAMHLOPHE ROAD, OF O ALEXANDRA STREET INTO TAXI RANK NI ALONG P17, DALTON, LOADING AND	DOFFLOADING ALONG THE WAY. PASS GREYST FLOADING, INTO MARTIN ROAD, HELLET ROAD, AND RETURN ALONG THE FORWARD ROUTE IN OFFLOADING ALONG THE WAY, PASS GREYSTO I REET, AND TURN LEFT INTO ALEXANDRA STREE	RICHMOND ROAD, CONNOR STREET, AND REVERSE. NE, BLUE HAZE, INTO P29 NTABAMHLOPHE
		HARRY MILLER ROAD, RIGHT INTO SUE THE TAXI RANK AND RETURN.	BWAY ROAD, RIGHT INTO ALBERT STREET, LEFT	INTO PHILLIP STREET, INTO ALEXANDRA
	AND RETURN.		DAD, INTO ALBERT STREET INTO PHILLIPS STREE	ET INTO ALEXANDRA STREET INTO TAXI RANK
12.13	2202EN2202EN0	00050205 - MDWEBU TO ESCOURT		
	LOCHSLOY, WE		ONG D1382, LEFT INTO P29, PASS EMTSHEZI HIG DAD, RICHMOND ROAD, CONNOR STREET, LEFT I	
12.14	2202EN2202EN0	00050206 - PHAPHAKHULU TO ESCOURT		
	LOADING AND C	OFFLOADING AND TURN RIGHT INTO R7	SAGITTARIUS AVENUE, PHAPHAKHULU INTO R74 4, INTO R103, INTO LORNE STREET, INTO HARDIN IG, LOADING AND RETURN ALONG THE FORWAR	NG STREET AND TURN RIGHT INTO

		<b>transport</b> Department: Transport Province of KwaZulu-Natal	GAZETTE LGKZNG47-2023-FEB REGION: ALL
12.15	2202EN2202EN0	0050207 - SHAYAMOYA TO ESCOURT.	
	LOADING AND C	FFLOADING, PASS SHAYAMOYA, NEWLANDS, L	NNOR STREET, INTO ALEXANDRA STREET INTO THE TAXI RANK. OFFLOADING,
	ALTERNATIVE R	OUTE	
		HARRY MILLER ROAD, SUBWAY ROAD, ALBERT THE FORWARD ROUTE IN REVERSE.	STREET, ALONG ALEXANDRA STREET INTO THE TAXI RANK AND
	SETTING DOWN	AND PICKING UP PASSENGERS:	
	STREET INTO 1 2.NARROWTEX	INTO LOSKOP ROAD. O BROOMCLIFFE ROAD. O BANK ROAD.	EXANDRA
12.16	FROM APPROVE SCHOOL, INTO HELLET ROAD, F	P29, NTABAMHLOPHE ROAD, OFFLOADING ONL	UNGWINI SCHOOL, A 1416, LOADING AND OFFLOADING INTO EMTSHEZI HIGH Y PASS SHAYAMOYA, NEWLANDS, LOCKSLOY, WEMBEZI INTO A MARTIN ROAD, LEFT INTO ALEXANDRA STREET INTO THE TAXI RANK, OFFLOADING AND LOADING
	ALTERNATIVE FROM P29 INTO AND RETURN.	HARRY MILLER ROAD, SUBWAY ROAD, ALBERT	STREET ALONG ALEXANDRA STREET, INTO THE TAXI RANK, OFFLOADING, LOADING
12.17	2202EN2202EN0	0050210 - SOBABILI TO ESCOURT	
	EMTSHEZI HIGH	SCHOOL, SHAYAMOYA, NEWLANDS, LOCHSLO	241, LEFT INTO P29 NTABAMHLOPHE ROAD LOADING AND OFFLOADING. PASS /, WEMBEZI INTO MARTIN ROAD, HELLET LEXANDRA STREET INTO THE TAXI RANK AND RETURN ALONG THE FORWARD ROUTE
	ALTRERANTIVE	ROUTE	
	FROM P29 INTO RETURN.	HARRY MILLER ROAD, SUBWAY ROAD, ALBERT	STREET, PHILLIP STREET ALONG ALEXANDRA STREET INTO THE TAXI RANK AND
	SETTING DOWN	AND PICKING UP PASSENGERS:	
	STREET INTO 1 2.NARROWTEX	INTO LOSKOP ROAD. O BROOMCLIFFE ROAD. O BANK ROAD.	EXANDRA
12.18	2202EN2202EN0	0050216 - ESTCOURT TO FORDEVILLE.	
	AVENUE, STRAI	GHT TO 8TH AVENUE, LEFT TO 9TH AVENUE, LE	REET, LEFT BOUGINVILLEA AND TURN RIGHT INTO 1ST AVENUE STRAIGHT TO 5TH FT TO 6TH AVENUE, RIGHT TO 4TH AVENUE, LEFT TO 3RD AVENUE STREET, LEFT O HIBISCUS AVENUES, LEFT INTO CANNA AVENUE, PASS THE FORDEVILLE HALL TO WARD ROUTE IN REVERSE
12.19	FROM APPROVE WAY. UP TO WE STREET INTO TA	MBEZI, PROCEED ALONG P29, INTO MARTIN RC AXI RANK AND RETURN ALONG THE FORWARD I	RN LEFT INTO P29 NTABAMHLOPHE ROAD LOADING AND OFFLOADING ALONG THE NAD, HELLET ROAD, RICHMOND ROAD, CONNOR STREET ,TURN INTO ALEXANDRA ROUTE IN REVERSE.
12.20	FROM APPROVE STREET, LEFT IN ROAD, PROCEE REVERSE ROUT ALTERNATIVE B FROM KHWEZI U STRAIGHT TILL	NTO ALBERT STREET DROP/PICK ALONG LEFT L D STRAIGHT THEN RIGHT UNNAMED ROAD TO K 'ES TO ESTCOURT TAXI RANK. ACKWARD ROUTE: JNNMAED ROADS WITH PASSENGERS INTO LEF	TURN RIGHT INTO ALEXANDRA STREET CROSSING ROBOTS TURN RIGHT PATERSON ORNE STREET CROSSING THE BRIDGE DROP/PICK PROCEED, TURN LEFT KEMPS HWEZI DROPPING OFF PASSENGERS AND PICKING UP PASSENGERS ALONG ROAD IN T KEMPS ROAD, TURN RIGHT R103 CROSSING THE BRIDGE BECOMES LORNE STREET PHILIP STREET THEN RIGHT INTO APPROVED TAXI RANK IN ESTCOURT

		transport		GAZETTE
9		Department:		LGKZNG47-2023-FEB
4		Transport Province of KwaZulu-Natal		REGION: ALL
1)	Application Num	nber: APP0151027	2)	Gazette Number: LGKZNG47-2023-FEB
-,	Applicant: CS N ID NO. 81010758 Association: ES		4)	Applicant Address: P.O BOX501 ESTCOURT 3310
	Existing Licence ID NO. NOT APP	• Holder: NOT APPLICABLE ·LICABLE	6)	Existing Licence Holder Address: NOT APPLICABLE
7)	Type of applicat	ion: NEW OPERATING LICENCE	8)	Operating Licence Number: NOTAVAILABLE
	Vehicle Type: M		10)	1 X 15 (SEATED) + 0 (STANDING)
,	Region: UTHUK			
12.1	2202EK2202EN00	0050211 - WEMBEZI TO ESCOURT		
	Q. DEPO, FIVE R OFFLOADING TU	OOM, NKWEZELA, TURN LEFT TO LOCKSLOY, NEWLANDS,	LOADING ROAD, H	NND WEMBEZI RANK, INTO LONGHOMES, MAHHASHINI, KHWEZI, V. 5 AND OFFLOADING AND TURN INTO C SECTION LOADING AND ELLET ROAD, CONNOR STREET AND TURN LEFT INTO ALEXANDRA )RWARD ROUTE IN REVERSE.
	ALTERNATIVE R	OUTE		
		AMHLOPHE ROAD, INTO HARRY MILLER ROAD, SUBWAY RO REET INTO TAXI RANK. OFFLOADING, LOADING AND RETUR		
	SETTING DOWN	AND PICKING UP PASSENGERS:		
	2. NARROWTEX		STREET	INTO TAXI RANK.
12.2	2202EN2202DR1	0050199 - HLATHIKHULU TO MOOI RIVER		
	ROUTE IN REVE	RSE.		1001 RIVER TAXI RANK AND RETURN ALONG THE FORWARD
12.3	PASSENGERS E	N ROUTE.	T WITHI	N THE PROVINCE KZN ONLY. NO PICKING OR SETTING DOWN OF
12.4	FROM APPROVE ALEXANDRA STR			TO R103, INTO LORNE STREET, INTO HARDING STREET, INTO RN ALONG THE FORWARD ROUTE IN REVERSE (SUBJECT TO
	ALTERNATIVE ROUTE. FROM APPROVED TAXI RANK IN FRERE, TURN RIGHT INTO R103, INTO LORNE STREET, INTO HARDING STREET, TURN INTO ALEXANDRA STREET INTO APPROVED TAXI RANK IN ALEXANDRA STREET AND RETURN ALONG FORWARD ROUTE IN REVERSE. SETTING DOWN AND PICKING UP PASSENGERS. 1. BACON FACTORY ROAD R103 INTO CONNOR STREET INTO ALEXANDRA STREET INTO TAXI RANK. 2. NARROWTEX INTO LOSKOP ROAD. 3. MASONITE INTO BROMCLIFFE ROAD. 4. MASONITE INTO BANK ROAD.			
12.5	FROM APPROVE PROCEED ALON	IG P29 OFFLOADING, PASS SHAYAMOYA, NEWLANDS, LOCK ND ROAD, CONNOR STREET, TURN LEFT TO ALEXANDRA ST	SLOY, V	DADING TOWARDS ESCOURT PASS UMTSHEZI HIGH SCHOOL, VEMBEZI TOWNSHIP ALONG P29 INTO MARTIN ROAD, HELLET ITO TAXI RANK OFFLOAD AND LOAD AND RETURN ALONG
	ALTERNATIVE R FROM P29 INTO	OUTE HARRY MILLER ROAD, ALBERT STREET, INTO PHILLIP STRE		) ALONG ALEXANDRA STREET, INTO TAXI RANK.
12.6	FROM APPROVE STREET, INTO A	LEXANDRA STREET, INTO ALEXANDRA STREET TAXI RANK		MOND ROAD, LEFT INTO ALBERT STREET, RIGHT INTO PHILLIP TURN ALONG THE FORWARD ROUTE IN REVERSE.
12.7	2202EN2202EN00050184 - ESIGODLWENI TO ESTCOURT FROM APPROVED TAXI RANK IN ESIGODLWENI, INTO R17, INTO AND ALONG R103, INTO LORNE STREET, INTO HARDING STREET, INTO ALEXANDRA STREET, INTO ALEXANDRA TAXI RANK AND RETURN ALONG FORWARD ROUTE IN REVERSE.			

		<b>transport</b> Department: Transport	GAZETTE LGKZNG47-2023-FEB
	AND SHOWE	Province of KwaZulu-Natal	REGION: ALL
12.8	2202EN2202EN	00050198 - HLATHIKHULU TO ESCOURT	
	POLICE STATIC	ON, TURN TO P29 LOADING ALONG THE ROUTE	TO P391, ALONG D1240, PROCEED ALONG P28-9 VIA NHLALAKAHLE NTABAMHLOPHE UP DUTCH GOODHOME, OFFLOADING ONLY ALONG P29 INTO MARTIN ROAD, HELLET ILEXANDRA STREET INTO TAXI RANK ESCOURT AND RETURN ALONG FORWARD ROUTE
		/ED TAXI RANK IN HLATHIKHULU P170, INTO R1( TREET RANK ESCOURT, DIRECT AND RETURN .	03, INTO DRUMMOND ROAD, INTO ALBERT STREET INTO HARDING STREET, INTO
	FROM APPROV	/ED TAXI RANK IN HLATHIKHULU P171 INTO R10 NDRA STREET INTO TAXI RANK ESCOURT AND	3, INTO P29, HARRY MILLER ROAD, SUBWAY ROAD, ALBERT STREET, PHILLIP STREET, RETURN.
	FROM APPROV		P379, PASSING KWADLAMINI, KWANDABA, JOIN P29, PROCEED TO HARRY MILLER T, ALEXANDRA STREET, INTO TAXI RANK ESCOURT. OFFLOADING, LOADING AND
	SETTING DOW	N AND PICKING UP PASSENGERS:	
	2. NARROWTE 3. MASONITE I	TORY ROAD R103 INTO CONNOR STREET INTO X INTO LOSKOP ROAD; VTO BROOMCLIFFE ROAD; NTO BANK ROAD; AND D BANK ROAD.	ALEXANDRA STREET INTO TAXI RANK.
12.9	2202EN2202EN	00050200 - ESCOURT TO HOSPITAL.	
			, LEFT INTO ALBERT STREET, RIGHT INTO DRUMMOND ROAD, INTO LORNE STREET NTO LORNE STREET, INTO HARDING STREET, INTO ALEXANDRA STREET INTO THE TAXI
	OR		
		I RANK INTO ALEXANDRA STREET, LEFT INTO H UTE IN REVERSE.	ARDING STREET, INTO THE R103 AND PROCEED TO COLITA AND RETURN ALONG THE
12.10	2202EN2202EN	00050201 - ESCOURT HOSTEL TO ESCOURT	
	DRUMMOND R		T INTO HARDING STREET, LEFT INTO ALBERT STREET, INTO EXTENSION ROAD, INTO FT INTO KEMPS ROAD AND PROCEED TO THE HOSTEL TAXI RANK AND RETURN ALONG
12.11	FROM APPROV	HE ROAD, OFFLOADING ONLY, PASS SHAYAMO	DING AND OFFLOADING INTO EMTSHEZI HIGH SCHOOL AND TURN RIGHT INTO P29 YA, NEWLANDS, LOCKSLOY AND WEMBEZI, INTO MARTIN ROAD, HELLET ROAD, NDRA STREET INTO TAXI RANK AND RETURN THE FORWARD ROUTE IN REVERSE.
		D HARRY MILLER ROAD, SUBWAY ROAD, ALBEF LOADING AND RETURN.	RT STREET, PHILLIP STREET, ALONG ALEXANDRA STREET INTO TAXI RANK
		D HARRY MILLER ROAD, SUBWAY ROAD, ALBEF LOADING AND RETURN.	RT STREET, PHILLIP STREET, ALONG ALEXANDRA STREET INTO TAXI RANK
12.12	FROM MHUBHE AND TURN RIG TURN LEFT INT FROM MHUBHE	HT INTO P29 NTABAMHLOPHE ROAD, OFFLOAD TO ALEXANDRA STREET INTO TAXI RANK AND F ENI ALONG P17, DALTON, LOADING AND OFFLO	DADING ALONG THE WAY. PASS GREYSTONE, HILTON FARM, WEMBEZI OFFLOADING ING, INTO MARTIN ROAD, HELLET ROAD, RICHMOND ROAD, CONNOR STREET, AND IETURN ALONG THE FORWARD ROUTE IN REVERSE. ADING ALONG THE WAY, PASS GREYSTONE, BLUE HAZE, INTO P29 NTABAMHLOPHE AND TURN LEFT INTO ALEXANDRA STREET, INTO TAXI RANK, OFFLOADING, LOADING
		D HARRY MILLER ROAD, RIGHT INTO SUBWAY F THE TAXI RANK AND RETURN.	ROAD, RIGHT INTO ALBERT STREET, LEFT INTO PHILLIP STREET, INTO ALEXANDRA
	FROM P29. INT AND RETURN.	O HARY MILLER ROAD, INTO SUBWAY ROAD, IN	TO ALBERT STREET INTO PHILLIPS STREET INTO ALEXANDRA STREET INTO TAXI RANK
12.13		00050205 - MDWEBU TO ESCOURT	
	LOCHSLOY, WI		1382, LEFT INTO P29, PASS EMTSHEZI HIGH SCHOOL, SHAYAMOYA, NEWLANDS, CHMOND ROAD, CONNOR STREET, LEFT INTO ALEXANDRA STREET, INTO TAXI RANK
12.14	2202EN2202EN	00050206 - PHAPHAKHULU TO ESCOURT	
	LOADING AND	OFFLOADING AND TURN RIGHT INTO R74, INTO	ARIUS AVENUE, PHAPHAKHULU INTO R74, WEENEN ROAD AND LEFT TO ESIGODLWENI, R103, INTO LORNE STREET, INTO HARDING STREET AND TURN RIGHT INTO IDING AND RETURN ALONG THE FORWARD ROUTE IN REVERSE.

		<b>transport</b> Department: Transport Province of KwaZulu-Natal		GAZETTE LGKZNG47-2023-FEB REGION: ALL
12.15	FROM APPROVE	0050207 - SHAYAMOYA TO ESCOURT. ED TAXI RANK IN KWA-XABA STORE, INT	O BOSHI, INTO SHAYAMOYA A, INTO SHAYAMO	YA B , RIGHT INTO P29, NTABAMHLOPHE ROAD,
	INTO MARTIN RO		ANDS, LÖCHSLOY, WEMBEZI, ÖFFLOADING ON OAD, CONNOR STREET, INTO ALEXANDRA STRI IN REVERSE.	
	ALTERNATIVE R	OUTE		
		HARRY MILLER ROAD, SUBWAY ROAD, THE FORWARD ROUTE IN REVERSE.	ALBERT STREET, ALONG ALEXANDRA STREET	INTO THE TAXI RANK AND
	SETTING DOWN	AND PICKING UP PASSENGERS:		
	1.BACON FACTO STREET INTO 1	DRY ROAD R103 INTO CONNOR STREET FAXI RANK.	INTO ALEXANDRA	
12.16	FROM APPROVE SCHOOL, INTO HELLET ROAD, F	P29, NTABAMHLOPHE ROAD, OFFLOAD	ABA, MHLUNGWINI SCHOOL, A 1416, LOADING A ING ONLY PASS SHAYAMOYA, NEWLANDS, LOC ID TURN LEFT INTO ALEXANDRA STREET INTO 1 SE.	KSLOY, WEMBEZI INTO A MARTIN ROAD,
	ALTERNATIVE FROM P29 INTO AND RETURN.	HARRY MILLER ROAD, SUBWAY ROAD,	ALBERT STREET ALONG ALEXANDRA STREET,	INTO THE TAXI RANK, OFFLOADING, LOADING
12.17	2202EN2202EN0	0050210 - SOBABILI TO ESCOURT		
	EMTSHEZI HIGH	SCHOOL, SHAYAMOYA, NEWLANDS, LO	LONG D1241, LEFT INTO P29 NTABAMHLOPHE R OCHSLOY, WEMBEZI INTO MARTIN ROAD, HELLE T INTO ALEXANDRA STREET INTO THE TAXI RAI	OAD LOADING AND OFFLOADING. PASS ET INK AND RETURN ALONG THE FORWARD ROUTE
	ALTRERANTIVE	ROUTE		
	FROM P29 INTO RETURN.	HARRY MILLER ROAD, SUBWAY ROAD,	ALBERT STREET, PHILLIP STREET ALONG ALE	(ANDRA STREET INTO THE TAXI RANK AND
	SETTING DOWN	AND PICKING UP PASSENGERS:		
	STREET INTO 1	DRY ROAD R103 INTO CONNOR STREET FAXI RANK. INTO LOSKOP ROAD.	INTO ALEXANDRA	
	3.MASONITE INT 4.MASONITE INT 5.MOSAIC INTO			
12.18	FROM APPROVE WAY. UP TO WE		AND TURN LEFT INTO P29 NTABAMHLOPHE RC RTIN ROAD, HELLET ROAD, RICHMOND ROAD, RWARD ROUTE IN REVERSE.	
12.19	FROM APPROVE STREET, LEFT II ROAD, PROCEE REVERSE ROUT ALTERNATIVE B FROM KHWEZI U	NTO ALBERT STREET DROP/PICK ALON D STRAIGHT THEN RIGHT UNNAMED RO 'ES TO ESTCOURT TAXI RANK. ACKWARD ROUTE: JNNMAED ROADS WITH PASSENGERS I	G LEFT LORNE STREET CROSSING THE BRIDGE )AD TO KHWEZI DROPPING OFF PASSENGERS / NTO LEFT KEMPS ROAD, TURN RIGHT R103 CRO	AND PICKING UP PASSÉNGERS ALONG ROAD IN
		HARDING STREET LEFT ALBERT STREE (ING PASSENGERS.	T RIGHT PHILIP STREET THEN RIGHT INTO APP	ROVED TAXI RANK IN ESTCOURT

		<b>transport</b> Department: Transport <b>Province of KwaZulu-Natal</b>		GAZETTE LGKZNG47-2023-FEB REGION: ALL
1)	Application Num	ber: APP0151028	2)	Gazette Number: LGKZNG47-2023-FEB
3)	Applicant: SD CE ID NO. 72010758 Association: ZAM		4)	Applicant Address: P.O BOX2438 PORT SHEPSTONE 4240
5)	Existing Licence ID NO. NOT APPL	Holder: NOT APPLICABLE ICABLE	6)	Existing Licence Holder Address: NOT APPLICABLE
7)	Type of application	on: NEW OPERATING LICENCE	8)	Operating Licence Number: NOTAVAILABLE
9)	Vehicle Type: MI		10)	1 X 15 (SEATED) + 0 (STANDING)
11)	Region: UGU-OG	WINI		
12.1	FROM ASSISI TA) BOSTON DRIFT R BACK.STOPPING THE FOLLOWING ESILENGENI, MPC EZIMBALINI, POR LEFT ONTO ST F, UMZIMKHULU RIN PROCEED TOWA BACK.STOPPING THE FOLLOWING ESILENGENI, MPC	IOAD CROSS UMZIMKHULU RIVER, TURN LEFT TO KOII POINTS:FROM ASSISI TAXI RANK MGOLOMI TURN LEF AREAS: ASSISI, MANGQUZUKA SCHOOL, KWAMAVUNO DNGWANE ZULU, STINI, SHESHISA, MAKHOWENI, TURI T SHEPSTONE, AN BACK.ALTERNATIVE: ASSISI TAXI F AITHS ROAD PROCEED ALONG WITH ST FAITHS ROAD /ER TURN RIGHT TO JOIN UMZIMKHULU SUGAR MILL F RDS PORT SHEPSTONE, TURN LEFT PASS BYTE GARA POINTS:FROM ASSISI TAXI RANK MGOLOMI TURN LEF AREAS: ASSISI, MANGQUZUKA SCHOOL, KWAMAVUNO	N UMZIMKHU T ONTO ST F GUZA, CHIEF M LEFT MASII SANK TO POF TOWARDS F GOAD TOWAF IGE, TAJ HOT T ONTO ST F GUZA, CHIEF N LEFT MASII	FAITHS ROAD TOWARDS PORT SHEPSTONE, TURN RIGHT ONTO LU SUGAR MILL ROAD TOWARDS PORT SHEPSTONE TAXI AN FAITHS ROAD, PICKING UP AND DROPPING OF PASSENGERS IN ROAD, MPAKAMENI, KWA MCHUNU, VUSHABA, GREENSIDE DAWANE, LOUISIANA, THANELA, EBRIDGINI, ESIBHANANENI, T SHEPSTONE VIA MARBURGFROM ASSISI TAXI RANK, TURN ORT SHEPSTONE, TUN RIGHT ONTO BOSTON DRIFT ACROSS ROS MARBURG, TURN LEFT ONTO NO MAIN HARING ROAD, TEL, TURN LEFT ONTO PORT SHEPSTONE TAXI RANK AND FAITHS ROAD, PICKING UP AND DROPPING OF PASSENGERS IN ROAD, MPAKAMENI, KWA MCHUNU, VUSHABA, GREENSIDE DAWANE, LOUISIANA, THANELA, EBRIDGINI, EMSHININI, EMTHINI, EL, PORT SHEPSTONE TAXI RANK, THANIHA, END

		<b>transport</b> Department: Transport Province of KwaZulu-Natal		GAZETTE LGKZNG47-2023-FEB REGION: ALL
1)	Application Num	iber: APP0151029	2)	Gazette Number: LGKZNG47-2023-FEB
	Applicant: SM Z ID NO. 50050252 Association: ES		4)	Applicant Address: P O BOX 242 COLENSO
5)	Existing Licence ID NO. NOT APP	Holder: NOT APPLICABLE LICABLE	6)	3360 Existing Licence Holder Address: NOT APPLICABLE
7)	Type of applicat	ion: NEW OPERATING LICENCE	8)	Operating Licence Number: NOTAVAILABLE
1	Vehicle Type: M		10)	1 X 15 (SEATED) + 0 (STANDING)
11)	Region: UTHUK	ELA	-	
12.1	FROM APPROVE Q. DEPO, FIVE R OFFLOADING TU	OOM, NKWEZELA, TURN LEFT TO LOCKSLOY, NEWLANDS, L IRN RIGHT INTO P29 NTABAMHLOPHE ROAD INTO MARTIN F XI RANK, OFFLOADING AND LOADING AND RETURN ALONG	LOADING	AND WEMBEZI RANK, INTO LONGHOMES, MAHHASHINI, KHWEZI, V. 3 AND OFFLOADING AND TURN INTO C SECTION LOADING AND ELLET ROAD, CONNOR STREET AND TURN LEFT INTO ALEXANDRA DRWARD ROUTE IN REVERSE.
	FROM P29 NTAB	AMHLOPHE ROAD, INTO HARRY MILLER ROAD, SUBWAY RC REET INTO TAXI RANK. OFFLOADING, LOADING AND RETURI		
	SETTING DOWN	AND PICKING UP PASSENGERS:		
	2. NARROWTEX		STREET	INTO TAXI RANK.
12.2	2202EN2202DR1	0050199 - HLATHIKHULU TO MOOI RIVER		
	ROUTE IN REVE	RSE.		/IOOI RIVER TAXI RANK AND RETURN ALONG THE FORWARD
12.3	2202EN2202EN00050177 - CHARTER: FROM ESTCOURT TAXI RANK TO POINT WITHIN THE PROVINCE KZN ONLY. NO PICKING OR SETTING DOWN OF PASSENGERS EN ROUTE.			
12.4	2202EN2202EN00050181 - CORNFIELDS TO ESCOURT FROM APPROVED TAXI RANK IN CORNFIELDS ALONG D489 LEFT INTO R74, LEFT INTO R103, INTO LORNE STREET, INTO HARDING STREET, INTO ALEXANDRA STREET TO APPROVED TAXI RANK IN ALEXANDRA STREET AND RETURN ALONG THE FORWARD ROUTE IN REVERSE (SUBJECT TO RESTRICTION NUMBER 5, PICKING UP AND SETTING DOWN ENROUTE).			
	ALTERNATIVE ROUTE. FROM APPROVED TAXI RANK IN FRERE, TURN RIGHT INTO R103, INTO LORNE STREET, INTO HARDING STREET, TURN INTO ALEXANDRA STREET INTO APPROVED TAXI RANK IN ALEXANDRA STREET AND RETURN ALONG FORWARD ROUTE IN REVERSE. SETTING DOWN AND PICKING UP PASSENGERS. 1. BACON FACTORY ROAD R103 INTO CONNOR STREET INTO ALEXANDRA STREET INTO TAXI RANK. 2. NARROWTEX INTO LOSKOP ROAD. 3. MASONITE INTO BROMCLIFFE ROAD. 4. MASONITE INTO BANK ROAD. 5. MOSALC INTO BANK ROAD.			
12.5	FROM APPROVE PROCEED ALON	G P29 OFFLOADING, PASS SHAYAMOYA, NEWLANDS, LOCK ID ROAD, CONNOR STREET, TURN LEFT TO ALEXANDRA ST	SLOY, V	DADING TOWARDS ESCOURT PASS UMTSHEZI HIGH SCHOOL, VEMBEZI TOWNSHIP ALONG P29 INTO MARTIN ROAD, HELLET ITO TAXI RANK OFFLOAD AND LOAD AND RETURN ALONG
	ALTERNATIVE R FROM P29 INTO	OUTE HARRY MILLER ROAD, ALBERT STREET, INTO PHILLIP STRE	ET ANI	D ALONG ALEXANDRA STREET, INTO TAXI RANK.
12.6	2202EN2202EN00 FROM APPROVE	0050183 - ESTCOURT TO MABHALONINI	O DRUM	IMOND ROAD, LEFT INTO ALBERT STREET, RIGHT INTO PHILLIP
12.7	FROM APPROVE	0050184 - ESIGODLWENI TO ESTCOURT D TAXI RANK IN ESIGODLWENI, INTO R17, INTO AND ALONG LEXANDRA TAXI RANK AND RETURN ALONG FORWARD ROL		NTO LORNE STREET, INTO HARDING STREET, INTO ALEXANDRA REVERSE.

		<b>transport</b> Department: Transport	GAZETTE LGKZNG47-2023-FEB
	AND SHOWE	Province of KwaZulu-Natal	REGION: ALL
12.8	2202EN2202EN	00050198 - HLATHIKHULU TO ESCOURT	
	POLICE STATIC	ON, TURN TO P29 LOADING ALONG THE ROUTE	TO P391, ALONG D1240, PROCEED ALONG P28-9 VIA NHLALAKAHLE NTABAMHLOPHE UP DUTCH GOODHOME, OFFLOADING ONLY ALONG P29 INTO MARTIN ROAD, HELLET LEXANDRA STREET INTO TAXI RANK ESCOURT AND RETURN ALONG FORWARD ROUTE
		/ED TAXI RANK IN HLATHIKHULU P170, INTO R10 TREET RANK ESCOURT, DIRECT AND RETURN .	33, INTO DRUMMOND ROAD, INTO ALBERT STREET INTO HARDING STREET, INTO
	FROM APPROV	/ED TAXI RANK IN HLATHIKHULU P171 INTO R10 NDRA STREET INTO TAXI RANK ESCOURT AND	3, INTO P29, HARRY MILLER ROAD, SUBWAY ROAD, ALBERT STREET, PHILLIP STREET, RETURN.
	FROM APPROV		P379, PASSING KWADLAMINI, KWANDABA, JOIN P29, PROCEED TO HARRY MILLER T, ALEXANDRA STREET, INTO TAXI RANK ESCOURT. OFFLOADING, LOADING AND
	SETTING DOW	N AND PICKING UP PASSENGERS:	
	2. NARROWTE 3. MASONITE I	TORY ROAD R103 INTO CONNOR STREET INTO . K INTO LOSKOP ROAD; VTO BROOMCLIFFE ROAD; NTO BANK ROAD; AND D BANK ROAD.	ALEXANDRA STREET INTO TAXI RANK.
12.9	2202EN2202EN	00050200 - ESCOURT TO HOSPITAL.	
			, LEFT INTO ALBERT STREET, RIGHT INTO DRUMMOND ROAD, INTO LORNE STREET NTO LORNE STREET, INTO HARDING STREET, INTO ALEXANDRA STREET INTO THE TAXI
	OR		
		I RANK INTO ALEXANDRA STREET, LEFT INTO H JTE IN REVERSE.	ARDING STREET, INTO THE R103 AND PROCEED TO COLITA AND RETURN ALONG THE
12.10	2202EN2202EN	00050201 - ESCOURT HOSTEL TO ESCOURT	
	DRUMMOND R		TINTO HARDING STREET, LEFT INTO ALBERT STREET, INTO EXTENSION ROAD, INTO FT INTO KEMPS ROAD AND PROCEED TO THE HOSTEL TAXI RANK AND RETURN ALONG
12.11	FROM APPROV	HE ROAD, OFFLOADING ONLY, PASS SHAYAMO'	DING AND OFFLOADING INTO EMTSHEZI HIGH SCHOOL AND TURN RIGHT INTO P29 YA, NEWLANDS, LOCKSLOY AND WEMBEZI, INTO MARTIN ROAD, HELLET ROAD, NDRA STREET INTO TAXI RANK AND RETURN THE FORWARD ROUTE IN REVERSE.
		D HARRY MILLER ROAD, SUBWAY ROAD, ALBEF LOADING AND RETURN.	IT STREET, PHILLIP STREET, ALONG ALEXANDRA STREET INTO TAXI RANK
		D HARRY MILLER ROAD, SUBWAY ROAD, ALBEF LOADING AND RETURN.	IT STREET, PHILLIP STREET, ALONG ALEXANDRA STREET INTO TAXI RANK
12.12	FROM MHUBHE AND TURN RIG TURN LEFT INT FROM MHUBHE	HT INTO P29 NTABAMHLOPHE ROAD, OFFLOAD O ALEXANDRA STREET INTO TAXI RANK AND F ENI ALONG P17, DALTON, LOADING AND OFFLO.	DADING ALONG THE WAY. PASS GREYSTONE, HILTON FARM, WEMBEZI OFFLOADING ING, INTO MARTIN ROAD, HELLET ROAD, RICHMOND ROAD, CONNOR STREET, AND IETURN ALONG THE FORWARD ROUTE IN REVERSE. ADING ALONG THE WAY, PASS GREYSTONE, BLUE HAZE, INTO P29 NTABAMHLOPHE AND TURN LEFT INTO ALEXANDRA STREET, INTO TAXI RANK, OFFLOADING, LOADING
		D HARRY MILLER ROAD, RIGHT INTO SUBWAY F THE TAXI RANK AND RETURN.	OAD, RIGHT INTO ALBERT STREET, LEFT INTO PHILLIP STREET, INTO ALEXANDRA
	FROM P29. INT AND RETURN.	O HARY MILLER ROAD, INTO SUBWAY ROAD, IN	TO ALBERT STREET INTO PHILLIPS STREET INTO ALEXANDRA STREET INTO TAXI RANK
12.13		00050205 - MDWEBU TO ESCOURT	
	LOCHSLOY, WI		1382, LEFT INTO P29, PASS EMTSHEZI HIGH SCHOOL, SHAYAMOYA, NEWLANDS, CHMOND ROAD, CONNOR STREET, LEFT INTO ALEXANDRA STREET, INTO TAXI RANK
12.14	2202EN2202EN	00050206 - PHAPHAKHULU TO ESCOURT	
	LOADING AND	OFFLOADING AND TURN RIGHT INTO R74, INTO	ARIUS AVENUE, PHAPHAKHULU INTO R74, WEENEN ROAD AND LEFT TO ESIGODLWENI, R103, INTO LORNE STREET, INTO HARDING STREET AND TURN RIGHT INTO DING AND RETURN ALONG THE FORWARD ROUTE IN REVERSE.

		transport Department: Transport Province of KwaZulu-Natal		GAZETTE LGKZNG47-2023-FEB REGION: ALL
12.15	2202EN2202EN0	0050207 - SHAYAMOYA TO ESCOURT.		
	LOADING AND C	FFLOADING, PASS SHAYAMOYA, NEWL	ANDS, LOCHSLOY, WEMBEZI, OFFLOADING ON DAD, CONNOR STREET, INTO ALEXANDRA STR	
	ALTERNATIVE R	OUTE		
		HARRY MILLER ROAD, SUBWAY ROAD, THE FORWARD ROUTE IN REVERSE.	ALBERT STREET, ALONG ALEXANDRA STREET	INTO THE TAXI RANK AND
	SETTING DOWN	AND PICKING UP PASSENGERS:		
	STREET INTO T 2.NARROWTEX	NTO LOSKOP ROAD. O BROOMCLIFFE ROAD. O BANK ROAD.	INTO ALEXANDRA	
12.16			KSLOY, WEMBEZI INTO A MARTIN ROAD,	
	ALTERNATIVE FROM P29 INTO AND RETURN.	HARRY MILLER ROAD, SUBWAY ROAD,	ALBERT STREET ALONG ALEXANDRA STREET,	INTO THE TAXI RANK, OFFLOADING, LOADING
12.17	2202EN2202EN0	0050210 - SOBABILI TO ESCOURT		
	EMTSHEZI HIGH	SCHOOL, SHAYAMOYA, NEWLANDS, LC	ONG D1241, LEFT INTO P29 NTABAMHLOPHE R ICHSLOY, WEMBEZI INTO MARTIN ROAD, HELLE INTO ALEXANDRA STREET INTO THE TAXI RAM	OAD LOADING AND OFFLOADING. PASS ET INK AND RETURN ALONG THE FORWARD ROUTE
	ALTRERANTIVE	ROUTE		
	FROM P29 INTO RETURN.	HARRY MILLER ROAD, SUBWAY ROAD,	ALBERT STREET, PHILLIP STREET ALONG ALEX	KANDRA STREET INTO THE TAXI RANK AND
	SETTING DOWN	AND PICKING UP PASSENGERS:		
	STREET INTO 1 2.NARROWTEX	INTO LOSKOP ROAD. O BROOMCLIFFE ROAD. O BANK ROAD.	INTO ALEXANDRA	
12.18	FROM APPROVE WAY. UP TO WE		AND TURN LEFT INTO P29 NTABAMHLOPHE RC RTIN ROAD, HELLET ROAD, RICHMOND ROAD, 1 WARD ROUTE IN REVERSE.	
12.19	FROM APPROVE STREET, LEFT II ROAD, PROCEE REVERSE ROUT ALTERNATIVE B FROM KHWEZI U STRAIGHT TILL	NTO ALBERT STREET DROP/PICK ALON( D STRAIGHT THEN RIGHT UNNAMED RC 'ES TO ESTCOURT TAXI RANK. ACKWARD ROUTE: JNNMAED ROADS WITH PASSENGERS II	& LEFT LORNE STREET CROSSING THE BRIDGE AD TO KHWEZI DROPPING OFF PASSENGERS /	AND PICKING UP PASSÉNGERS ALONG ROAD IN

		<b>transport</b> Department: Transport Province of KwaZulu-Natal		GAZETTE LGKZNG47-2023-FEB REGION: ALL	
3)	Applicant: SF SI		2) 4)	Gazette Number: LGKZNG47-2023-FEB Applicant Address: P.O BOX 1980 ESTCOURT 3310	
	Existing Licence ID NO. NOT APF	e Holder: NOT APPLICABLE PLICABLE	6)	Existing Licence Holder Address: NOT APPLICABLE	
7)	Type of applicat	ion: NEW OPERATING LICENCE	8)	Operating Licence Number: NOTAVAILABLE	
1	Vehicle Type: M			1 X 15 (SEATED) + 0 (STANDING)	
1.1	Region: UTHUK		,		
12.1	2202EK2202EN0	0050211 - WEMBEZI TO ESCOURT			
	FROM APPROVED TAXI RANK IN WEMBEZI TO APPROVED TAXI RANK IN ESCOURT AND WEMBEZI RANK, INTO LONGHOMES, MAHHASHINI, KHWEZI, V. Q. DEPO, FIVE ROOM, NKWEZELA, TURN LEFT TO LOCKSLOY, NEWLANDS, LOADING AND OFFLOADING AND TURN INTO C SECTION LOADING AND OFFLOADING TURN RIGHT INTO P29 NTABAMHLOPHE ROAD INTO MARTIN ROAD, HELLET ROAD, CONNOR STREET AND TURN LEFT INTO ALEXANDRA STREET INTO TAXI RANK, OFFLOADING AND LOADING AND RETURN ALONG THE FORWARD ROUTE IN REVERSE.				
	ALTERNATIVE R	OUTE			
	ALEXANDRA ST	REET INTO TAXI RANK. OFFLOADING, LOADING AND		BERT STREET, PHILLIP STREET, AND TURN RIGHT INTO ORWARD ROUTE IN REVERSE.	
	SETTING DOWN	AND PICKING UP PASSENGERS:			
	1. BACON FACTORY ROAD R103 INTO CONNOR STREET INTO ALEXANDRA STREET INTO TAXI RANK. 2. NARROWTEX INTO LOSKOP ROAD. 3. MASONITE INTO BROOMCLIFFE ROAD. 4. MASONITE INTO BANK ROAD. 5. MOSAIC INTO BANK ROAD.				
12.2	2202EN2202DR10050199 - HLATHIKHULU TO MOOI RIVER				
	FROM HLATHIKHULU TAXI RANK, INTO P169, PROCEED TO P1-7, INTO K. P. X. 0088 MOOI RIVER TAXI RANK AND RETURN ALONG THE FORWARD ROUTE IN REVERSE.				
12.3	FROM APPROVE ALEXANDRA ST		EET AND RETU	TO R103, INTO LORNE STREET, INTO HARDING STREET, INTO RN ALONG THE FORWARD ROUTE IN REVERSE (SUBJECT TO	
	APPROVED TAX SETTING DOWN 1. BACON FACTO 2. NARROWTEX	ED TAXI RANK IN FRERE, TURN RIGHT INTO R103, INT I RANK IN ALEXANDRA STREET AND RETURN ALONG AND PICKING UP PASSENGERS. DRY ROAD R103 INTO CONNOR STREET INTO ALEXA INTO LOSKOP ROAD. TO BROOMCLIFFE ROAD. TO BANK ROAD.	FORWARD RC		
12.4	FROM APPROVE PROCEED ALON	IG P29 OFFLOADING, PASS SHAYAMOYA, NEWLANDS ND ROAD, CONNOR STREET, TURN LEFT TO ALEXAN	S, LOCKSLOY, V	DADING TOWARDS ESCOURT PASS UMTSHEZI HIGH SCHOOL, VEMBEZI TOWNSHIP ALONG P29 INTO MARTIN ROAD, HELLET ITO TAXI RANK OFFLOAD AND LOAD AND RETURN ALONG	
	ALTERNATIVE R	OUTE HARRY MILLER ROAD, ALBERT STREET, INTO PHILL	IP STREET AND	ALONG ALEXANDRA STREET, INTO TAXI BANK	
12.5	2202EN2202EN0 FROM APPROVE	0050183 - ESTCOURT TO MABHALONINI	03, INTO DRUN	MOND ROAD, LEFT INTO ALBERT STREET, RIGHT INTO PHILLIP	
12.6	2202EN2202EN00050184 - ESIGODLWENI TO ESTCOURT FROM APPROVED TAXI RANK IN ESIGODLWENI, INTO R17, INTO AND ALONG R103, INTO LORNE STREET, INTO HARDING STREET, INTO ALEXANDRA STREET, INTO ALEXANDRA TAXI RANK AND RETURN ALONG FORWARD ROUTE IN REVERSE.				
12.7	2202EN2202EN0	0050197 - GCINUSIZI TO ESCOURT			
	SCHOOL, PROC			ND OFFLOADING TOWARDS ESCOURT PASS MTSHEZI HIGH NNOR STREET, LEFT INTO ALEXANDRA STREET, INTO TAXI RANK	
	ALTERNATIVE R	OUTE.			
		INTO HARRY MILLER ROAD, RIGHT INTO SUBWAY R NK AND RETURN ALONG FORWARD ROTE IN REVER		TO ALBERT STREET, LEFT INTO PHILLIP STREET INTO ALEXANDRA	
	SETTING DOWN	AND PICKING UP PASSENGERS:			
	2. NARROWTEX	DRY ROAD R103 INTO CONNOR STREET INTO ALEXA INTO LOSKOP ROAD; TO BROOMCLIFFE ROAD; BANK ROAD.	NDRA STREET	INTO TAXI RANK.	

		<b>transport</b> Department: Transport Province of KwaZulu-Natal		GAZETTE LGKZNG47-2023-FEB REGION: ALL
12.8	2202EN2202EN0	00050198 - HLATHIKHULU TO ESCOURT		
	POLICE STATIO	N, TURN TO P29 LOADING ALONG THE F	1326, INTO P391, ALONG D1240, PROCEED ALONG ROUTE UP DUTCH GOODHOME, OFFLOADING ON INTO ALEXANDRA STREET INTO TAXI RANK ESC	LY ALONG P29 INTO MARTIN ROAD, HELLET
	FROM APPROVI	ED TAXI RANK IN HLATHIKHULU P170, IN REET RANK ESCOURT, DIRECT AND RE	ITO R103, INTO DRUMMOND ROAD, INTO ALBERT TURN .	STREET INTO HARDING STREET, INTO
	FROM APPROV	ED TAXI RANK IN HLATHIKHULU P171 IN IDRA STREET INTO TAXI RANK ESCOUR	TO R103, INTO P29, HARRY MILLER ROAD, SUBW T AND RETURN.	AY ROAD, ALBERT STREET, PHILLIP STREET,
	FROM APPROV		28 JOIN P379, PASSING KWADLAMINI, KWANDABA STREET, ALEXANDRA STREET, INTO TAXI RANK	
	SETTING DOWN	AND PICKING UP PASSENGERS:		
	2. NARROWTEX 3. MASONITE IN	INTO LOSKOP ROAD; TO BROOMCLIFFE ROAD; TO BANK ROAD; AND	T INTO ALEXANDRA STREET INTO TAXI RANK.	
12.9	2202EN2202EN0	00050201 - ESCOURT HOSTEL TO ESCOU	JRT	
	DRUMMOND RC	T TAXI RANK INTO ALEXANDRA STREET DAD, LEFT INTO LORNE STREET, INTO R ROUTE IN REVERSE	, RIGHT INTO HARDING STREET, LEFT INTO ALB 103, LEFT INTO KEMPS ROAD AND PROCEED TO	ERT STREET, INTO EXTENSION ROAD, INTO THE HOSTEL TAXI RANK AND RETURN ALONG
12.10	FROM POST OF RIGHT INTO JAM MOTORS) TO GI SIR FREDERICK AVENUE, TURN TURN RIGHT IN	MMIE DE WAAL AVENUE (DRAKENSVIEW OOD STREET (CHRISTIAN CENTRE), TUÏ \$ ROAD. TURN TO SYMONDS ROAD, LEF RIGHT INTO CHERRY STREET, TURN RI	T, TURN RIGHT INTO RICHMOND ROAD (SPAR) B ) TURN RIGHT INTO NTABAMHLOPHE ROAD. TUF RN INTO JAMMIE DE WAAL AVENUE, TURN RIGHT T INTO GEORGE SMITH STREET, TURN LEFT INTI GHT INTO ABELIA STREET, TURN, RIGHT INTO BI ZABETH AVENUE, TURN LEFT INTO SUBWAY ROA IG THE FORWARD ROUTE IN REVERSE.	IN LEFT INTO BRICKHILL ROAD (GERRY'S I INTO DOVETREE AVENUE, TURN RIGHT TO D BRICKHILL, TURN LEFT INTO ELIZABETH RICKHILL ROAD, LEFT INTO BROOM ROAD,
12.11	FROM APPROVI	E ROAD, OFFLOADING ONLY, PASS SHA	79 LOADING AND OFFLOADING INTO EMTSHEZI H VYAMOYA, NEWLANDS, LOCKSLOY AND WEMBEZ ALEXANDRA STREET INTO TAXI RANK AND RETU	I, INTO MARTIN ROAD, HELLET ROAD,
		HARRY MILLER ROAD, SUBWAY ROAD, OADING AND RETURN.	ALBERT STREET, PHILLIP STREET, ALONG ALEX	ANDRA STREET INTO TAXI RANK
	OFFLOADING, L	OADING AND RETURN.	ALBERT STREET, PHILLIP STREET, ALONG ALEX	ANDRA STREET INTO TAXI RANK
12.12	FROM MHUBHE AND TURN RIGH TURN LEFT INTO FROM MHUBHE	HT INTO P29 NTABAMHLOPHE ROAD, OF O ALEXANDRA STREET INTO TAXI RANK NI ALONG P17, DALTON, LOADING AND	D OFFLOADING ALONG THE WAY. PASS GREYSTO FLOADING, INTO MARTIN ROAD, HELLET ROAD, AND RETURN ALONG THE FORWARD ROUTE IN OFFLOADING ALONG THE WAY, PASS GREYSTOI TREET, AND TURN LEFT INTO ALEXANDRA STREI	RICHMOND ROAD, CONNOR STREET, AND REVERSE. NE, BLUE HAZE, INTO P29 NTABAMHLOPHE
		HARRY MILLER ROAD, RIGHT INTO SUE THE TAXI RANK AND RETURN.	BWAY ROAD, RIGHT INTO ALBERT STREET, LEFT	INTO PHILLIP STREET, INTO ALEXANDRA
	FROM P29. INTO AND RETURN.	D HARY MILLER ROAD, INTO SUBWAY RO	OAD, INTO ALBERT STREET INTO PHILLIPS STREE	ET INTO ALEXANDRA STREET INTO TAXI RANK
12.13	2202EN2202EN0	00050205 - MDWEBU TO ESCOURT		
	LOCHSLOY, WE		ONG D1382, LEFT INTO P29, PASS EMTSHEZI HIG DAD, RICHMOND ROAD, CONNOR STREET, LEFT I	
12.14	2202EN2202EN0	00050206 - PHAPHAKHULU TO ESCOURT	-	
	LOADING AND C	OFFLOADING AND TURN RIGHT INTO R7	SAGITTARIUS AVENUE, PHAPHAKHULU INTO R74 4, INTO R103, INTO LORNE STREET, INTO HARDIN 4G, LOADING AND RETURN ALONG THE FORWAR	NG STREET AND TURN RIGHT INTO

		<b>transport</b> Department: Transport Province of KwaZulu-Natal	GAZETTE LGKZNG47-2023-FEB REGION: ALL
12.15	2202EN2202EN0	0050207 - SHAYAMOYA TO ESCOURT.	
	LOADING AND C	FFLOADING, PASS SHAYAMOYA, NEWLAND	SHI, INTO SHAYAMOYA A, INTO SHAYAMOYA B , RIGHT INTO P29, NTABAMHLOPHE ROAD, S, LOCHSLOY, WEMBEZI, OFFLOADING ONLY, CONNOR STREET, INTO ALEXANDRA STREET INTO THE TAXI RANK. OFFLOADING, VERSE.
	ALTERNATIVE R	OUTE	
		HARRY MILLER ROAD, SUBWAY ROAD, ALBE THE FORWARD ROUTE IN REVERSE.	RT STREET, ALONG ALEXANDRA STREET INTO THE TAXI RANK AND
	SETTING DOWN	AND PICKING UP PASSENGERS:	
	STREET INTO T 2.NARROWTEX	INTO LOSKOP ROAD. TO BROOMCLIFFE ROAD. TO BANK ROAD.	ALEXANDRA
12.16	FROM APPROVE SCHOOL, INTO HELLET ROAD, I	P29, NTABAMHLOPHE ROAD, OFFLOADING O	MHLUNGWINI SCHOOL, A 1416, LOADING AND OFFLOADING INTO EMTSHEZI HIGH NLY PASS SHAYAMOYA, NEWLANDS, LOCKSLOY, WEMBEZI INTO A MARTIN ROAD, RN LEFT INTO ALEXANDRA STREET INTO THE TAXI RANK, OFFLOADING AND LOADING
	ALTERNATIVE FROM P29 INTO AND RETURN.	HARRY MILLER ROAD, SUBWAY ROAD, ALBE	RT STREET ALONG ALEXANDRA STREET, INTO THE TAXI RANK, OFFLOADING, LOADING
12.17	2202EN2202EN0	0050210 - SOBABILI TO ESCOURT	
	EMTSHEZI HIGH	SCHOOL, SHAYAMOYA, NEWLANDS, LOCHS	D1241, LEFT INTO P29 NTABAMHLOPHE ROAD LOADING AND OFFLOADING. PASS OY, WEMBEZI INTO MARTIN ROAD, HELLET D ALEXANDRA STREET INTO THE TAXI RANK AND RETURN ALONG THE FORWARD ROUTE
	ALTRERANTIVE	ROUTE	
	FROM P29 INTO RETURN.	HARRY MILLER ROAD, SUBWAY ROAD, ALBE	RT STREET, PHILLIP STREET ALONG ALEXANDRA STREET INTO THE TAXI RANK AND
	SETTING DOWN	AND PICKING UP PASSENGERS:	
	STREET INTO 2.NARROWTEX	INTO LOSKOP ROAD. TO BROOMCLIFFE ROAD. TO BANK ROAD.	ALEXANDRA
12.18	2202EN2202EN0	0050216 - ESTCOURT TO FORDEVILLE.	
	AVENUE, STRAI	GHT TO 8TH AVENUE, LEFT TO 9TH AVENUE,	STREET, LEFT BOUGINVILLEA AND TURN RIGHT INTO 1ST AVENUE STRAIGHT TO 5TH LEFT TO 6TH AVENUE, RIGHT TO 4TH AVENUE, LEFT TO 3RD AVENUE STREET, LEFT & TO HIBISCUS AVENUES, LEFT INTO CANNA AVENUE, PASS THE FORDEVILLE HALL TO DRWARD ROUTE IN REVERSE
12.19	FROM APPROVE WAY. UP TO WE		TURN LEFT INTO P29 NTABAMHLOPHE ROAD LOADING AND OFFLOADING ALONG THE ROAD, HELLET ROAD, RICHMOND ROAD, CONNOR STREET ,TURN INTO ALEXANDRA D ROUTE IN REVERSE.
12.20	FROM APPROVE STREET, LEFT II ROAD, PROCEE REVERSE ROUT ALTERNATIVE B FROM KHWEZI U STRAIGHT TILL	NTO ALBERT STREET DROP/PICK ALONG LEF D STRAIGHT THEN RIGHT UNNAMED ROAD T 'ES TO ESTCOURT TAXI RANK. ACKWARD ROUTE: JNNMAED ROADS WITH PASSENGERS INTO I	ERS TURN RIGHT INTO ALEXANDRA STREET CROSSING ROBOTS TURN RIGHT PATERSON T LORNE STREET CROSSING THE BRIDGE DROP/PICK PROCEED, TURN LEFT KEMPS O KHWEZI DROPPING OFF PASSENGERS AND PICKING UP PASSENGERS ALONG ROAD IN EFT KEMPS ROAD, TURN RIGHT R103 CROSSING THE BRIDGE BECOMES LORNE STREET HT PHILIP STREET THEN RIGHT INTO APPROVED TAXI RANK IN ESTCOURT

		transport			GAZETTE
1		Department: Transport			LGKZNG47-2023-FEB
	And and a second second second second second second second second second second second second second second second second second second second second second second second second second second second second second second second second second second second second second second second second second second second second second second second second second second second second second second second second second second second second second second second second second second second second second second second second second second second second second second second second second second second second second second second second second second second second second second second second second second second second second second second second second second second second second second second second second second second second second second second second second second second second second second second second second second second second second second second second second second second second second second second second second second second second second second second second second second second second second second second second second second second second second second second second second second second second second second second second second second second second second second second second second second second second second second second second second second second second second second second second second second second second second second second second second second second second second second second second second second second second second second second second second second second second second second second second second second second second second second second second second second second second second second second second second second second second second second second second second s	Province of KwaZulu-Natal			REGION: ALL
1)	Application Nun	<b>ber:</b> APP0151031	:	2)	Gazette Number: LGKZNG47-2023-FEB
	Applicant: M MC ID NO. 49071655			4)	Applicant Address: P.O BOX 298
		TCOURT DISTRICT TAXI ASSOCIATION			ESTCOURT 3310
	Existing Licence ID NO. NOT APF	Holder: NOT APPLICABLE		6)	Existing Licence Holder Address: NOT APPLICABLE
7)	Type of applicat	ion: NEW OPERATING LICENCE	:	B)	Operating Licence Number: NOTAVAILABLE
	Vehicle Type: M			10)	1 X 15 (SEATED) + 0 (STANDING)
,	Region: UTHUK				
12.1		0050211 - WEMBEZI TO ESCOURT			
	FROM APPROVED TAXI RANK IN WEMBEZI TO APPROVED TAXI RANK IN ESCOURT AND WEMBEZI RANK, INTO LONGHOMES, MAHHASHINI, KHWEZI, V. Q. DEPO, FIVE ROOM, NKWEZELA, TURN LEFT TO LOCKSLOY, NEWLANDS, LOADING AND OFFLOADING AND TURN INTO C SECTION LOADING AND OFFLOADING TURN RIGHT INTO P29 NTABAMHLOPHE ROAD INTO MARTIN ROAD, HELLET ROAD, CONNOR STREET AND TURN LEFT INTO ALEXANDRA STREET INTO TAXI RANK, OFFLOADING AND LOADING AND RETURN ALONG THE FORWARD ROUTE IN REVERSE.				
	ALTERNATIVE R	OUTE			
		AMHLOPHE ROAD, INTO HARRY MILLER RO REET INTO TAXI RANK. OFFLOADING, LOADI			ERT STREET, PHILLIP STREET, AND TURN RIGHT INTO DRWARD ROUTE IN REVERSE.
	SETTING DOWN	AND PICKING UP PASSENGERS:			
	1. BACON FACTORY ROAD R103 INTO CONNOR STREET INTO ALEXANDRA STREET INTO TAXI RANK. 2. NARROWTEX INTO LOSKOP ROAD. 3. MASONITE INTO BROMCLIFFE ROAD. 4. MASONITE INTO BANK ROAD. 5. MOSAIC INTO BANK ROAD.				
12.2	2202EN2202DR1	0050199 - HLATHIKHULU TO MOOI RIVER			
	FROM HLATHIKHULU TAXI RANK, INTO P169, PROCEED TO P1-7, INTO K. P. X. 0088 MOOI RIVER TAXI RANK AND RETURN ALONG THE FORWARD ROUTE IN REVERSE.				
12.3	FROM APPROVE		DRA STREET AND		FO R103, INTO LORNE STREET, INTO HARDING STREET, INTO RN ALONG THE FORWARD ROUTE IN REVERSE (SUBJECT TO
	APPROVED TAX SETTING DOWN 1. BACON FACTO	ED TAXI RANK IN FRERE, TURN RIGHT INTO I I RANK IN ALEXANDRA STREET AND RETUR AND PICKING UP PASSENGERS. DRY ROAD R103 INTO CONNOR STREET INT	N ALONG FORWAR	RD RO	
12.4	FROM APPROVE PROCEED ALON	IG P29 OFFLOADING, PASS SHAYAMOYA, NE ND ROAD, CONNOR STREET, TURN LEFT TO	WLANDS, LOCKSI	OY, W	ADING TOWARDS ESCOURT PASS UMTSHEZI HIGH SCHOOL, IEMBEZI TOWNSHIP ALONG P29 INTO MARTIN ROAD, HELLET TO TAXI RANK OFFLOAD AND LOAD AND RETURN ALONG
	ALTERNATIVE R		O PHILLIP STREE	T AND	ALONG ALEXANDRA STREET, INTO TAXI RANK.
12.5	2202EN2202EN0 FROM APPROVE	0050183 - ESTCOURT TO MABHALONINI ED TAXI RANK IN MABHALONINI, INTO AND A	LONG R103, INTO	DRUM	MOND ROAD, LEFT INTO ALBERT STREET, RIGHT INTO PHILLIP FURN ALONG THE FORWARD ROUTE IN REVERSE.
12.6	FROM APPROVE	0050184 - ESIGODLWENI TO ESTCOURT ED TAXI RANK IN ESIGODLWENI, INTO R17, IN LEXANDRA TAXI RANK AND RETURN ALONG	NTO AND ALONG F G FORWARD ROUT	103, II E IN R	NTO LORNE STREET, INTO HARDING STREET, INTO ALEXANDRA EVERSE.
12.7		0050197 - GCINUSIZI TO ESCOURT			
	SCHOOL, PROC				ND OFFLOADING TOWARDS ESCOURT PASS MTSHEZI HIGH INOR STREET, LEFT INTO ALEXANDRA STREET, INTO TAXI RANK
	ALTERNATIVE R	OUTE.			
		INTO HARRY MILLER ROAD, RIGHT INTO SU ANK AND RETURN ALONG FORWARD ROTE I		HT INT	O ALBERT STREET, LEFT INTO PHILLIP STREET INTO ALEXANDRA
	SETTING DOWN	AND PICKING UP PASSENGERS:			
	2. NARROWTEX	DRY ROAD R103 INTO CONNOR STREET INT INTO LOSKOP ROAD; TO BROOMCLIFFE ROAD; BANK ROAD.	O ALEXANDRA ST	REETI	NTO TAXI RANK.

		<b>transport</b> Department: Transport	GAZETTE LGKZNG47-2023-FEB REGION: ALL
	AND AND AND AND AND AND AND AND AND AND	Province of KwaZulu-Natal	REGION. ALL
12.8	2202EN2202EN	00050198 - HLATHIKHULU TO ESCOURT	
	POLICE STATIC	ON, TURN TO P29 LOADING ALONG THE ROUTE	NTO P391, ALONG D1240, PROCEED ALONG P28-9 VIA NHLALAKAHLE NTABAMHLOPHE E UP DUTCH GOODHOME, OFFLOADING ONLY ALONG P29 INTO MARTIN ROAD, HELLET ALEXANDRA STREET INTO TAXI RANK ESCOURT AND RETURN ALONG FORWARD ROUTE
	FROM APPROV	ED TAXI RANK IN HLATHIKHULU P170, INTO R REET RANK ESCOURT, DIRECT AND RETURN	103, INTO DRUMMOND ROAD, INTO ALBERT STREET INTO HARDING STREET, INTO $\cdot$
	FROM APPROV	ED TAXI RANK IN HLATHIKHULU P171 INTO R1 NDRA STREET INTO TAXI RANK ESCOURT AND	03, INTO P29, HARRY MILLER ROAD, SUBWAY ROAD, ALBERT STREET, PHILLIP STREET, RETURN.
	FROM APPROV		N P379, PASSING KWADLAMINI, KWANDABA, JOIN P29, PROCEED TO HARRY MILLER ET, ALEXANDRA STREET, INTO TAXI RANK ESCOURT. OFFLOADING, LOADING AND
	SETTING DOW	N AND PICKING UP PASSENGERS:	
	2. NARROWTEX 3. MASONITE IN	FORY ROAD R103 INTO CONNOR STREET INTC ( INTO LOSKOP ROAD; ITO BROOMCLIFFE ROAD; ITO BANK ROAD; AND D BANK ROAD.	ALEXANDRA STREET INTO TAXI RANK.
12.9		00050201 - ESCOURT HOSTEL TO ESCOURT	
	DRUMMOND R		IT INTO HARDING STREET, LEFT INTO ALBERT STREET, INTO EXTENSION ROAD, INTO EFT INTO KEMPS ROAD AND PROCEED TO THE HOSTEL TAXI RANK AND RETURN ALONG
12.10	FROM POST OF RIGHT INTO JA MOTORS) TO G SIR FREDERICI AVENUE, TURN TURN RIGHT IN	MMIE DE WAAL AVENUE (DRAKENSVIEW) TUR IOOD STREET (CHRISTIAN CENTRE), TURN INT < ROAD. TURN TO SYMONDS ROAD, LEFT INT( I RIGHT INTO CHERRY STREET, TURN RIGHT I	RN RIGHT INTO RICHMOND ROAD (SPAR) BECOMING ROLLAND HELLET AVENUE, TURN N RIGHT INTO NTABAMHLOPHE ROAD. TURN LEFT INTO BRICKHILL ROAD (GERRY'S O JAMMIE DE WAAL AVENUE, TURN RIGHT INTO DOVETREE AVENUE, TURN RIGHT TO O GEORGE SMITH STREET, TURN LEFT INTO BRICKHILL, TURN LEFT INTO ELIZABETH NTO ABELIA STREET, TURN, RIGHT INTO BRICKHILL ROAD, LEFT INTO BROOM ROAD, H AVENUE, TURN LEFT INTO BRICKHILL ROAD, LEFT INTO BROOM ROAD, H AVENUE, TURN LEFT INTO BRICKHILL ROAD, LEFT STREET, LEFT FORWARD ROUTE IN REVERSE.
12.11	FROM APPROV	IE ROAD, OFFLOADING ONLY, PASS SHAYAMO	ADING AND OFFLOADING INTO EMTSHEZI HIGH SCHOOL AND TURN RIGHT INTO P29 YA, NEWLANDS, LOCKSLOY AND WEMBEZI, INTO MARTIN ROAD, HELLET ROAD, ANDRA STREET INTO TAXI RANK AND RETURN THE FORWARD ROUTE IN REVERSE.
		) HARRY MILLER ROAD, SUBWAY ROAD, ALBE LOADING AND RETURN.	RT STREET, PHILLIP STREET, ALONG ALEXANDRA STREET INTO TAXI RANK
		) HARRY MILLER ROAD, SUBWAY ROAD, ALBE LOADING AND RETURN.	RT STREET, PHILLIP STREET, ALONG ALEXANDRA STREET INTO TAXI RANK
12.12	FROM MHUBHE AND TURN RIG TURN LEFT INT FROM MHUBHE	HT INTO P29 NTABAMHLOPHE ROAD, OFFLOA O ALEXANDRA STREET INTO TAXI RANK AND ENI ALONG P17, DALTON, LOADING AND OFFLO	LOADING ALONG THE WAY. PASS GREYSTONE, HILTON FARM, WEMBEZI OFFLOADING DING, INTO MARTIN ROAD, HELLET ROAD, RICHMOND ROAD, CONNOR STREET, AND RETURN ALONG THE FORWARD ROUTE IN REVERSE. DADING ALONG THE WAY, PASS GREYSTONE, BLUE HAZE, INTO P29 NTABAMHLOPHE , AND TURN LEFT INTO ALEXANDRA STREET, INTO TAXI RANK, OFFLOADING, LOADING
		) HARRY MILLER ROAD, RIGHT INTO SUBWAY THE TAXI RANK AND RETURN.	ROAD, RIGHT INTO ALBERT STREET, LEFT INTO PHILLIP STREET, INTO ALEXANDRA
	FROM P29. INT AND RETURN.	O HARY MILLER ROAD, INTO SUBWAY ROAD, II	NTO ALBERT STREET INTO PHILLIPS STREET INTO ALEXANDRA STREET INTO TAXI RANK
12.13	2202EN2202EN	00050205 - MDWEBU TO ESCOURT	
	LOCHSLOY, WE		D1382, LEFT INTO P29, PASS EMTSHEZI HIGH SCHOOL, SHAYAMOYA, NEWLANDS, ICHMOND ROAD, CONNOR STREET, LEFT INTO ALEXANDRA STREET, INTO TAXI RANK
12.14	2202EN2202EN	00050206 - PHAPHAKHULU TO ESCOURT	
	LOADING AND	OFFLOADING AND TURN RIGHT INTO R74, INT	TARIUS AVENUE, PHAPHAKHULU INTO R74, WEENEN ROAD AND LEFT TO ESIGODLWENI, O R103, INTO LORNE STREET, INTO HARDING STREET AND TURN RIGHT INTO ADING AND RETURN ALONG THE FORWARD ROUTE IN REVERSE.

		transport	GAZETTE
22		Department:	LGKZNG47-2023-FEB
		Transport	
A.	SISTRUME SAUTE	Province of KwaZulu-Natal	REGION: ALL
12.15	2202EN2202EN0	00050207 - SHAYAMOYA TO ESCOURT.	
	LOADING AND C	OFFLOADING, PASS SHAYAMOYA, NEWLAN	BOSHI, INTO SHAYAMOYA A, INTO SHAYAMOYA B , RIGHT INTO P29, NTABAMHLOPHE ROAD, IDS, LOCHSLOY, WEMBEZI, OFFLOADING ONLY, D, CONNOR STREET, INTO ALEXANDRA STREET INTO THE TAXI RANK. OFFLOADING, REVERSE.
	ALTERNATIVE R	OUTE	
		HARRY MILLER ROAD, SUBWAY ROAD, AL THE FORWARD ROUTE IN REVERSE.	BERT STREET, ALONG ALEXANDRA STREET INTO THE TAXI RANK AND
	SETTING DOWN	I AND PICKING UP PASSENGERS:	
	STREET INTO 1 2.NARROWTEX	INTO LOSKOP ROAD. FO BROOMCLIFFE ROAD. FO BANK ROAD.	TO ALEXANDRA
12.16	16 2202EN2202EN00050208 - ESTCOURT TO ESTCOURT FROM APPROVED TAXI RANK IN MVUNDLWENI KWANDABA, MHLUNGWINI SCHOOL, A 1416, LOADING AND OFFLOADING INTO EMTSHEZI HIGH SCHOOL, INTO P29, NTABAMHLOPHE ROAD, OFFLOADING ONLY PASS SHAYAMOYA, NEWLANDS, LOCKSLOY, WEMBEZI INTO A MARTIN ROAD, HELLET ROAD, RICHMOND ROAD, CONNOR STREET AND TURN LEFT INTO ALEXANDRA STREET INTO THE TAXI RANK, OFFLOADING AND LOADING AND RETURN ALONG THE FORWARD ROUTE IN REVERSE.		ONLY PASS SHAYAMOYA, NEWLANDS, LOCKSLOY, WEMBEZI INTO A MARTIN ROAD, TURN LEFT INTO ALEXANDRA STREET INTO THE TAXI RANK, OFFLOADING AND LOADING
	ALTERNATIVE FROM P29 INTO AND RETURN.	HARRY MILLER ROAD, SUBWAY ROAD, AL	BERT STREET ALONG ALEXANDRA STREET, INTO THE TAXI RANK, OFFLOADING, LOADING
12.17	2202EN2202EN0	00050210 - SOBABILI TO ESCOURT	
	EMTSHEZI HIGH	SCHOOL, SHAYAMOYA, NEWLANDS, LOC	NG D1241, LEFT INTO P29 NTABAMHLOPHE ROAD LOADING AND OFFLOADING. PASS HSLOY, WEMBEZI INTO MARTIN ROAD, HELLET NTO ALEXANDRA STREET INTO THE TAXI RANK AND RETURN ALONG THE FORWARD ROUTE
	ALTRERANTIVE	ROUTE	
	FROM P29 INTO RETURN.	HARRY MILLER ROAD, SUBWAY ROAD, AL	BERT STREET, PHILLIP STREET ALONG ALEXANDRA STREET INTO THE TAXI RANK AND
	SETTING DOWN	I AND PICKING UP PASSENGERS:	
	STREET INTO T 2.NARROWTEX	INTO LOSKOP ROAD. FO BROOMCLIFFE ROAD. FO BANK ROAD.	TO ALEXANDRA
12.18	2202EN2202EN0	00050216 - ESTCOURT TO FORDEVILLE.	
	AVENUE, STRAI	GHT TO 8TH AVENUE, LEFT TO 9TH AVENU	NG STREET, LEFT BOUGINVILLEA AND TURN RIGHT INTO 1ST AVENUE STRAIGHT TO 5TH IE, LEFT TO 6TH AVENUE, RIGHT TO 4TH AVENUE, LEFT TO 3RD AVENUE STREET, LEFT ACK TO HIBISCUS AVENUES, LEFT INTO CANNA AVENUE, PASS THE FORDEVILLE HALL TO E FORWARD ROUTE IN REVERSE
12.19	FROM APPROVE WAY. UP TO WE		ND TURN LEFT INTO P29 NTABAMHLOPHE ROAD LOADING AND OFFLOADING ALONG THE IN ROAD, HELLET ROAD, RICHMOND ROAD, CONNOR STREET ,TURN INTO ALEXANDRA ARD ROUTE IN REVERSE.

		transport		GAZETTE
1		Department: Transport		LGKZNG47-2023-FEB
	AND AND A SAUG	Province of KwaZulu-Natal		REGION: ALL
1)	Application Nun	nber: APP0151032	2)	Gazette Number: LGKZNG47-2023-FEB
	Applicant: H.M M ID NO. 86051452 Association: ES		4)	Applicant Address: P.O BOX 912 ESTCOURT 3310
	Existing Licence ID NO. NOT APP	Holder: NOT APPLICABLE LICABLE	6)	Existing Licence Holder Address: NOT APPLICABLE
7)	Type of applicat	ion: NEW OPERATING LICENCE	8)	Operating Licence Number: NOTAVAILABLE
	Vehicle Type: M		10)	1 X 15 (SEATED) + 0 (STANDING)
,	Region: UTHUK			
12.1	2202EK2202EN0	0050211 - WEMBEZI TO ESCOURT		
	FROM APPROVED TAXI RANK IN WEMBEZI TO APPROVED TAXI RANK IN ESCOURT AND WEMBEZI RANK, INTO LONGHOMES, MAHHASHINI, KHWEZI, V. Q. DEPO, FIVE ROOM, NKWEZELA, TURN LEFT TO LOCKSLOY, NEWLANDS, LOADING AND OFFLOADING AND TURN INTO C SECTION LOADING AND OFFLOADING TURN RIGHT INTO P29 NTABAMHLOPHE ROAD INTO MARTIN ROAD, HELLET ROAD, CONNOR STREET AND TURN LEFT INTO ALEXANDRA STREET INTO TAXI RANK, OFFLOADING AND LOADING AND RETURN ALONG THE FORWARD ROUTE IN REVERSE.			
	ALTERNATIVE R	OUTE		
		AMHLOPHE ROAD, INTO HARRY MILLER ROAD, SUBW REET INTO TAXI RANK. OFFLOADING, LOADING AND R		BERT STREET, PHILLIP STREET, AND TURN RIGHT INTO DRWARD ROUTE IN REVERSE.
	SETTING DOWN	AND PICKING UP PASSENGERS:		
	1. BACON FACTORY ROAD R103 INTO CONNOR STREET INTO ALEXANDRA STREET INTO TAXI RANK. 2. NARROWTEX INTO LOSKOP ROAD. 3. MASONITE INTO BROOMCLIFFE ROAD. 4. MASONITE INTO BANK ROAD. 5. MOSAIC INTO BANK ROAD.			INTO TAXI RANK.
12.2	2202EN2202DR1	0050199 - HLATHIKHULU TO MOOI RIVER		
	ROUTE IN REVE	RSE.		1001 RIVER TAXI RANK AND RETURN ALONG THE FORWARD
12.3	2202EN2202EN0 PASSENGERS E			I THE PROVINCE KZN ONLY. NO PICKING OR SETTING DOWN OF
12.4	FROM APPROVE ALEXANDRA ST		ET AND RETU	TO R103, INTO LORNE STREET, INTO HARDING STREET, INTO RN ALONG THE FORWARD ROUTE IN REVERSE (SUBJECT TO
	ALTERNATIVE ROUTE. FROM APPROVED TAXI RANK IN FRERE, TURN RIGHT INTO R103, INTO LORNE STREET, INTO HARDING STREET, TURN INTO ALEXANDRA STREET INTO APPROVED TAXI RANK IN ALEXANDRA STREET AND RETURN ALONG FORWARD ROUTE IN REVERSE. SETTING DOWN AND PICKING UP PASSENGERS. 1. BACON FACTORY ROAD R103 INTO CONNOR STREET INTO ALEXANDRA STREET INTO TAXI RANK. 2. NARROWTEX INTO LOSKOP ROAD.			UTE IN REVERSE.
		FO BROOMCLIFFE ROAD. FO BANK ROAD.		
12.5	FROM APPROVE PROCEED ALON	G P29 OFFLOADING, PASS SHAYAMOYA, NEWLANDS, NO ROAD, CONNOR STREET, TURN LEFT TO ALEXAND	LOCKSLOY, V	ADING TOWARDS ESCOURT PASS UMTSHEZI HIGH SCHOOL, /EMBEZI TOWNSHIP ALONG P29 INTO MARTIN ROAD, HELLET TO TAXI RANK OFFLOAD AND LOAD AND RETURN ALONG
	ALTERNATIVE R FROM P29 INTO	OUTE HARRY MILLER ROAD, ALBERT STREET, INTO PHILLIP	STREET AND	) ALONG ALEXANDRA STREET, INTO TAXI RANK.
12.6	FROM APPROVE STREET, INTO A	LEXANDRA STREET, INTO ALEXANDRA STREET TAXI F		MOND ROAD, LEFT INTO ALBERT STREET, RIGHT INTO PHILLIP FURN ALONG THE FORWARD ROUTE IN REVERSE.
12.7	FROM APPROVE	0050184 - ESIGODLWENI TO ESTCOURT D TAXI RANK IN ESIGODLWENI, INTO R17, INTO AND A LEXANDRA TAXI RANK AND RETURN ALONG FORWAR		NTO LORNE STREET, INTO HARDING STREET, INTO ALEXANDRA EVERSE.

		transport		GAZETTE
235		Department:		
		Transport		LGKZNG47-2023-FEB
	Millione ANI	Province of KwaZulu-Nata	1	REGION: ALL
12.8	2202EN2202EN0	00050198 - HLATHIKHULU TO ESCOURT	r	
	POLICE STATIO	N, TURN TO P29 LOADING ALONG THE	C1326, INTO P391, ALONG D1240, PROCEED ALON E ROUTE UP DUTCH GOODHOME, OFFLOADING O T INTO ALEXANDRA STREET INTO TAXI RANK ES	NLY ALONG P29 INTO MARTIN ROAD, HELLET
		ED TAXI RANK IN HLATHIKHULU P170, REET RANK ESCOURT, DIRECT AND R	INTO R103, INTO DRUMMOND ROAD, INTO ALBER IETURN .	T STREET INTO HARDING STREET, INTO
	FROM APPROVE	ED TAXI RANK IN HLATHIKHULU P171 I IDRA STREET INTO TAXI RANK ESCOU	NTO R103, INTO P29, HARRY MILLER ROAD, SUBV IRT AND RETURN.	VAY ROAD, ALBERT STREET, PHILLIP STREET,
	FROM APPROVE		P28 JOIN P379, PASSING KWADLAMINI, KWANDAB P STREET, ALEXANDRA STREET, INTO TAXI RANK	
	SETTING DOWN	I AND PICKING UP PASSENGERS:		
	2. NARROWTEX 3. MASONITE IN	INTO LOSKOP ROAD; TO BROOMCLIFFE ROAD; TO BANK ROAD; AND	ET INTO ALEXANDRA STREET INTO TAXI RANK.	
12.9	2202EN2202EN0	00050200 - ESCOURT TO HOSPITAL.		
			STREET, LEFT INTO ALBERT STREET, RIGHT INT G R103, INTO LORNE STREET, INTO HARDING STF	
	OR			
		RANK INTO ALEXANDRA STREET, LEF TE IN REVERSE.	T INTO HARDING STREET, INTO THE R103 AND PI	ROCEED TO COLITA AND RETURN ALONG THE
12.10	2202EN2202EN0	00050201 - ESCOURT HOSTEL TO ESCO	DURT	
	DRUMMOND RC		ET, RIGHT INTO HARDING STREET, LEFT INTO ALE R103, LEFT INTO KEMPS ROAD AND PROCEED TO	
12.11	FROM APPROVE NTABAMHLOPH	E ROAD, OFFLOADING ONLY, PASS SH	VI '379 LOADING AND OFFLOADING INTO EMTSHEZI 'AYAMOYA, NEWLANDS, LOCKSLOY AND WEMBE O ALEXANDRA STREET INTO TAXI RANK AND RET	ZI, INTO MARTIN ROAD, HELLET ROAD,
		HARRY MILLER ROAD, SUBWAY ROAI OADING AND RETURN.	D, ALBERT STREET, PHILLIP STREET, ALONG ALE	XANDRA STREET INTO TAXI RANK
		HARRY MILLER ROAD, SUBWAY ROAI OADING AND RETURN.	D, ALBERT STREET, PHILLIP STREET, ALONG ALE	XANDRA STREET INTO TAXI RANK
12.12	FROM MHUBHE AND TURN RIGH TURN LEFT INTO FROM MHUBHE	IT INTO P29 NTABAMHLOPHE ROAD, C O ALEXANDRA STREET INTO TAXI RAN NI ALONG P17, DALTON, LOADING ANI	ND OFFLOADING ALONG THE WAY. PASS GREYST >FFLOADING, INTO MARTIN ROAD, HELLET ROAD IK AND RETURN ALONG THE FORWARD ROUTE II O OFFLOADING ALONG THE WAY, PASS GREYSTO STREET, AND TURN LEFT INTO ALEXANDRA STRE	, RICHMOND ROAD, CONNOR STREET, AND N REVERSE. DNE, BLUE HAZE, INTO P29 NTABAMHLOPHE
		HARRY MILLER ROAD, RIGHT INTO SU THE TAXI RANK AND RETURN.	JBWAY ROAD, RIGHT INTO ALBERT STREET, LEF	T INTO PHILLIP STREET, INTO ALEXANDRA
	FROM P29. INTO AND RETURN.	) HARY MILLER ROAD, INTO SUBWAY	ROAD, INTO ALBERT STREET INTO PHILLIPS STRE	ET INTO ALEXANDRA STREET INTO TAXI RANK
12.13	2202EN2202EN0	00050205 - MDWEBU TO ESCOURT		
	LOCHSLOY, WE		ALONG D1382, LEFT INTO P29, PASS EMTSHEZI HI ROAD, RICHMOND ROAD, CONNOR STREET, LEFT	
12.14	2202EN2202EN0	00050206 - PHAPHAKHULU TO ESCOUF	3T	
	LOADING AND C	OFFLOADING AND TURN RIGHT INTO R	) SAGITTARIUS AVENUE, PHAPHAKHULU INTO R7 874, INTO R103, INTO LORNE STREET, INTO HARD 1NG, LOADING AND RETURN ALONG THE FORWA	ING STREET AND TURN RIGHT INTO

		<b>transport</b> Department: Transport Province of KwaZulu-Natal	GAZETTE LGKZNG47-2023-FEB REGION: ALL
12.15	FROM APPROVE	FFLOADING, PASS SHAYAMOYA, NEWLAND	SHI, INTO SHAYAMOYA A, INTO SHAYAMOYA B , RIGHT INTO P29, NTABAMHLOPHE ROAD, S, LOCHSLOY, WEMBEZI, OFFLOADING ONLY, CONNOR STREET, INTO ALEXANDRA STREET INTO THE TAXI RANK. OFFLOADING,
	LOADING AND R	ETURN ALONG THE FORWARD ROUTE IN R	VERSE.
	FROM P29 INTO		ERT STREET, ALONG ALEXANDRA STREET INTO THE TAXI RANK AND
	SETTING DOWN	AND PICKING UP PASSENGERS:	
	STREET INTO T 2.NARROWTEX	NTO LOSKOP ROAD. O BROOMCLIFFE ROAD. O BANK ROAD.	ALEXANDRA
12.16	FROM APPROVE SCHOOL, INTO HELLET ROAD, F	P29, NTABAMHLOPHE ROAD, OFFLOADING	MHLUNGWINI SCHOOL, A 1416, LOADING AND OFFLOADING INTO EMTSHEZI HIGH INLY PASS SHAYAMOYA, NEWLANDS, LOCKSLOY, WEMBEZI INTO A MARTIN ROAD, RN LEFT INTO ALEXANDRA STREET INTO THE TAXI RANK, OFFLOADING AND LOADING
	ALTERNATIVE FROM P29 INTO AND RETURN.	HARRY MILLER ROAD, SUBWAY ROAD, ALB	ERT STREET ALONG ALEXANDRA STREET, INTO THE TAXI RANK, OFFLOADING, LOADING
12.17	2202EN2202EN0	0050210 - SOBABILI TO ESCOURT	
	EMTSHEZI HIGH	SCHOOL, SHAYAMOYA, NEWLANDS, LOCHS	ED1241, LEFT INTO P29 NTABAMHLOPHE ROAD LOADING AND OFFLOADING. PASS LOY, WEMBEZI INTO MARTIN ROAD, HELLET O ALEXANDRA STREET INTO THE TAXI RANK AND RETURN ALONG THE FORWARD ROUTE
	ALTRERANTIVE	ROUTE	
	FROM P29 INTO RETURN.	HARRY MILLER ROAD, SUBWAY ROAD, ALB	ERT STREET, PHILLIP STREET ALONG ALEXANDRA STREET INTO THE TAXI RANK AND
	SETTING DOWN	AND PICKING UP PASSENGERS:	
	STREET INTO 1 2.NARROWTEX I	NTO LOSKOP ROAD. O BROOMCLIFFE ROAD. O BANK ROAD.	ALEXANDRA
12.18	FROM APPROVE WAY. UP TO WE	0050215 - ESTCOURT TO ZWELISHA: D TAXI RANK IN ZWELITSHA LOCATION ANI MBEZI, PROCEED ALONG P29, INTO MARTII IXI RANK AND RETURN ALONG THE FORWA	TURN LEFT INTO P29 NTABAMHLOPHE ROAD LOADING AND OFFLOADING ALONG THE ROAD, HELLET ROAD, RICHMOND ROAD, CONNOR STREET ,TURN INTO ALEXANDRA RD ROUTE IN REVERSE.
12.19	FROM APPROVE STREET, LEFT IN ROAD, PROCEEI REVERSE ROUT ALTERNATIVE B FROM KHWEZI U STRAIGHT TILL I	ITO ALBERT STREET DROP/PICK ALONG LE D STRAIGHT THEN RIGHT UNNAMED ROAD ES TO ESTCOURT TAXI RANK. ACKWARD ROUTE: INNMAED ROADS WITH PASSENGERS INTO	ERS TURN RIGHT INTO ALEXANDRA STREET CROSSING ROBOTS TURN RIGHT PATERSON FT LORNE STREET CROSSING THE BRIDGE DROP/PICK PROCEED, TURN LEFT KEMPS O KHWEZI DROPPING OFF PASSENGERS AND PICKING UP PASSENGERS ALONG ROAD IN LEFT KEMPS ROAD, TURN RIGHT R103 CROSSING THE BRIDGE BECOMES LORNE STREET IHT PHILIP STREET THEN RIGHT INTO APPROVED TAXI RANK IN ESTCOURT

		transport		GAZETTE
Q.		Department:		LGKZNG47-2023-FEB
		Transport Province of KwaZulu-Natal		REGION: ALL
	Sold State			
1		hber: APP0151035	2)	Gazette Number: LGKZNG47-2023-FEB
	Applicant: NS M ID NO. 93121308		4)	Applicant Address: P.O BOX 158
	Association: ES	TCOURT DISTRICT TAXI ASSOCIATION		ESTCOURT 3310
	Existing Licence ID NO. NOT APP	Holder: NOT APPLICABLE	6)	Existing Licence Holder Address: NOT APPLICABLE
7)	Type of applicat	ion: NEW OPERATING LICENCE	8)	Operating Licence Number: NOTAVAILABLE
	Vehicle Type: M		10)	1 X 15 (SEATED) + 0 (STANDING)
,	Region: UTHUKE			
12.1	2202EK2202EN00	0050211 - WEMBEZI TO ESCOURT		
	Q. DEPO, FIVE R OFFLOADING TU	OOM, NKWEZELA, TURN LEFT TO LOCKSLOY, NEWLANDS,	LOADIN( ROAD, H	NND WEMBEZI RANK, INTO LONGHOMES, MAHHASHINI, KHWEZI, V. 5 AND OFFLOADING AND TURN INTO C SECTION LOADING AND ELLET ROAD, CONNOR STREET AND TURN LEFT INTO ALEXANDRA )RWARD ROUTE IN REVERSE.
	ALTERNATIVE R	OUTE		
		AMHLOPHE ROAD, INTO HARRY MILLER ROAD, SUBWAY R REET INTO TAXI RANK. OFFLOADING, LOADING AND RETUR		
	SETTING DOWN	AND PICKING UP PASSENGERS:		
	2. NARROWTEX		STREET	INTO TAXI RANK.
12.2	2202EN2202DR1	0050199 - HLATHIKHULU TO MOOI RIVER		
	ROUTE IN REVE	RSE.		1001 RIVER TAXI RANK AND RETURN ALONG THE FORWARD
12.3	2202EN2202EN0 PASSENGERS E		T WITHI	N THE PROVINCE KZN ONLY. NO PICKING OR SETTING DOWN OF
12.4	FROM APPROVE	0050181 - CORNFIELDS TO ESCOURT D TAXI RANK IN CORNFIELDS ALONG D489 LEFT INTO R74, TEET TO APPROVED TAXI RANK IN ALEXANDRA STREET AN UMBER 5, PICKING UP AND SETTING DOWN ENROUTE).	LEFT IN ID RETU	TO R103, INTO LORNE STREET, INTO HARDING STREET, INTO RN ALONG THE FORWARD ROUTE IN REVERSE (SUBJECT TO
	ALTERNATIVE ROUTE. FROM APPROVED TAXI RANK IN FRERE, TURN RIGHT INTO R103, INTO LORNE STREET, INTO HARDING STREET, TURN INTO ALEXANDRA STREET INTO APPROVED TAXI RANK IN ALEXANDRA STREET AND RETURN ALONG FORWARD ROUTE IN REVERSE. SETTING DOWN AND PICKING UP PASSENGERS. 1. BACON FACTORY ROAD R103 INTO CONNOR STREET INTO ALEXANDRA STREET INTO TAXI RANK.			
	2. NARROWTEX INTO LOSKOP ROAD. 3. MASONITE INTO BROMCLIFFE ROAD. 4. MASONITE INTO BANK ROAD. 5. MOSAIC INTO BANK ROAD.			
12.5	FROM APPROVE PROCEED ALON	G P29 OFFLOADING, PASS SHAYAMOYA, NEWLANDS, LOCH ID ROAD, CONNOR STREET, TURN LEFT TO ALEXANDRA S	KSLOY, V	DADING TOWARDS ESCOURT PASS UMTSHEZI HIGH SCHOOL, VEMBEZI TOWNSHIP ALONG P29 INTO MARTIN ROAD, HELLET ITO TAXI RANK OFFLOAD AND LOAD AND RETURN ALONG
	ALTERNATIVE R FROM P29 INTO	OUTE HARRY MILLER ROAD, ALBERT STREET, INTO PHILLIP STRI	EET ANI	) ALONG ALEXANDRA STREET, INTO TAXI RANK.
12.6	FROM APPROVE	0050183 - ESTCOURT TO MABHALONINI ED TAXI RANK IN MABHALONINI, INTO AND ALONG R103, INT LEXANDRA STREET, INTO ALEXANDRA STREET TAXI RANK		MOND ROAD, LEFT INTO ALBERT STREET, RIGHT INTO PHILLIP TURN ALONG THE FORWARD ROUTE IN REVERSE.
12.7	2202EN2202EN00050184 - ESIGODLWENI TO ESTCOURT FROM APPROVED TAXI RANK IN ESIGODLWENI, INTO R17, INTO AND ALONG R103, INTO LORNE STREET, INTO HARDING STREET, INTO ALEXANDRA STREET, INTO ALEXANDRA TAXI RANK AND RETURN ALONG FORWARD ROUTE IN REVERSE.			

		<b>transport</b> Department: Transport	GAZETTE LGKZNG47-2023-FEB
	AND SHOWE	Province of KwaZulu-Natal	REGION: ALL
12.8	2202EN2202EN	00050198 - HLATHIKHULU TO ESCOURT	
	POLICE STATIC	ON, TURN TO P29 LOADING ALONG THE ROUTE	TO P391, ALONG D1240, PROCEED ALONG P28-9 VIA NHLALAKAHLE NTABAMHLOPHE UP DUTCH GOODHOME, OFFLOADING ONLY ALONG P29 INTO MARTIN ROAD, HELLET ILEXANDRA STREET INTO TAXI RANK ESCOURT AND RETURN ALONG FORWARD ROUTE
		/ED TAXI RANK IN HLATHIKHULU P170, INTO R1( TREET RANK ESCOURT, DIRECT AND RETURN .	03, INTO DRUMMOND ROAD, INTO ALBERT STREET INTO HARDING STREET, INTO
	FROM APPROV	/ED TAXI RANK IN HLATHIKHULU P171 INTO R10 NDRA STREET INTO TAXI RANK ESCOURT AND	3, INTO P29, HARRY MILLER ROAD, SUBWAY ROAD, ALBERT STREET, PHILLIP STREET, RETURN.
	FROM APPROV		P379, PASSING KWADLAMINI, KWANDABA, JOIN P29, PROCEED TO HARRY MILLER T, ALEXANDRA STREET, INTO TAXI RANK ESCOURT. OFFLOADING, LOADING AND
	SETTING DOW	N AND PICKING UP PASSENGERS:	
	2. NARROWTE 3. MASONITE I	TORY ROAD R103 INTO CONNOR STREET INTO X INTO LOSKOP ROAD; VTO BROOMCLIFFE ROAD; NTO BANK ROAD; AND D BANK ROAD.	ALEXANDRA STREET INTO TAXI RANK.
12.9	2202EN2202EN	00050200 - ESCOURT TO HOSPITAL.	
			, LEFT INTO ALBERT STREET, RIGHT INTO DRUMMOND ROAD, INTO LORNE STREET NTO LORNE STREET, INTO HARDING STREET, INTO ALEXANDRA STREET INTO THE TAXI
	OR		
		I RANK INTO ALEXANDRA STREET, LEFT INTO H UTE IN REVERSE.	ARDING STREET, INTO THE R103 AND PROCEED TO COLITA AND RETURN ALONG THE
12.10	2202EN2202EN	00050201 - ESCOURT HOSTEL TO ESCOURT	
	DRUMMOND R		T INTO HARDING STREET, LEFT INTO ALBERT STREET, INTO EXTENSION ROAD, INTO FT INTO KEMPS ROAD AND PROCEED TO THE HOSTEL TAXI RANK AND RETURN ALONG
12.11	FROM APPROV	HE ROAD, OFFLOADING ONLY, PASS SHAYAMO	DING AND OFFLOADING INTO EMTSHEZI HIGH SCHOOL AND TURN RIGHT INTO P29 YA, NEWLANDS, LOCKSLOY AND WEMBEZI, INTO MARTIN ROAD, HELLET ROAD, NDRA STREET INTO TAXI RANK AND RETURN THE FORWARD ROUTE IN REVERSE.
		D HARRY MILLER ROAD, SUBWAY ROAD, ALBEF LOADING AND RETURN.	RT STREET, PHILLIP STREET, ALONG ALEXANDRA STREET INTO TAXI RANK
		D HARRY MILLER ROAD, SUBWAY ROAD, ALBEF LOADING AND RETURN.	RT STREET, PHILLIP STREET, ALONG ALEXANDRA STREET INTO TAXI RANK
12.12	FROM MHUBHE AND TURN RIG TURN LEFT INT FROM MHUBHE	HT INTO P29 NTABAMHLOPHE ROAD, OFFLOAD TO ALEXANDRA STREET INTO TAXI RANK AND F ENI ALONG P17, DALTON, LOADING AND OFFLO	DADING ALONG THE WAY. PASS GREYSTONE, HILTON FARM, WEMBEZI OFFLOADING ING, INTO MARTIN ROAD, HELLET ROAD, RICHMOND ROAD, CONNOR STREET, AND IETURN ALONG THE FORWARD ROUTE IN REVERSE. ADING ALONG THE WAY, PASS GREYSTONE, BLUE HAZE, INTO P29 NTABAMHLOPHE AND TURN LEFT INTO ALEXANDRA STREET, INTO TAXI RANK, OFFLOADING, LOADING
		D HARRY MILLER ROAD, RIGHT INTO SUBWAY F THE TAXI RANK AND RETURN.	ROAD, RIGHT INTO ALBERT STREET, LEFT INTO PHILLIP STREET, INTO ALEXANDRA
	FROM P29. INT AND RETURN.	O HARY MILLER ROAD, INTO SUBWAY ROAD, IN	TO ALBERT STREET INTO PHILLIPS STREET INTO ALEXANDRA STREET INTO TAXI RANK
12.13		00050205 - MDWEBU TO ESCOURT	
	LOCHSLOY, WI		1382, LEFT INTO P29, PASS EMTSHEZI HIGH SCHOOL, SHAYAMOYA, NEWLANDS, CHMOND ROAD, CONNOR STREET, LEFT INTO ALEXANDRA STREET, INTO TAXI RANK
12.14	2202EN2202EN	00050206 - PHAPHAKHULU TO ESCOURT	
	LOADING AND	OFFLOADING AND TURN RIGHT INTO R74, INTO	ARIUS AVENUE, PHAPHAKHULU INTO R74, WEENEN ROAD AND LEFT TO ESIGODLWENI, R103, INTO LORNE STREET, INTO HARDING STREET AND TURN RIGHT INTO IDING AND RETURN ALONG THE FORWARD ROUTE IN REVERSE.

		<b>transport</b> Department: Transport Province of KwaZulu-Natal		GAZETTE LGKZNG47-2023-FEB REGION: ALL
12.15	FROM APPROVE LOADING AND C INTO MARTIN RO	FFLOADING, PASS SHAYAMOYA, NEWLA	NDS, LOCHSLOY, WEMBEZI, OFFLOADING ON AD, CONNOR STREET, INTO ALEXANDRA STR	YA B , RIGHT INTO P29, NTABAMHLOPHE ROAD, LY, EET INTO THE TAXI RANK. OFFLOADING,
	ALTERNATIVE R FROM P29 INTO RETURN ALONG		LBERT STREET, ALONG ALEXANDRA STREET	INTO THE TAXI RANK AND
	1.BACON FACTO STREET INTO 1 2.NARROWTEX	INTO LOSKOP ROAD. TO BROOMCLIFFE ROAD. TO BANK ROAD.	ITO ALEXANDRA	
12.16	FROM APPROVE SCHOOL, INTO HELLET ROAD, F	P29, NTABAMHLOPHE ROAD, OFFLOADIN	A, MHLUNGWINI SCHOOL, A 1416, LOADING A G ONLY PASS SHAYAMOYA, NEWLANDS, LOC TURN LEFT INTO ALEXANDRA STREET INTO 1 2.	KSLOY, WEMBEZI INTO A MARTIN ROAD,
	ALTERNATIVE FROM P29 INTO AND RETURN.	HARRY MILLER ROAD, SUBWAY ROAD, A	LBERT STREET ALONG ALEXANDRA STREET,	INTO THE TAXI RANK, OFFLOADING, LOADING
12.17	FROM APPROVE EMTSHEZI HIGH	SCHOOL, SHAYAMOYA, NEWLANDS, LOC	NG D1241, LEFT INTO P29 NTABAMHLOPHE R HSLOY, WEMBEZI INTO MARTIN ROAD, HELLE NTO ALEXANDRA STREET INTO THE TAXI RAM	OAD LOADING AND OFFLOADING. PASS ET IK AND RETURN ALONG THE FORWARD ROUTE
	ALTRERANTIVE FROM P29 INTO RETURN.		LBERT STREET, PHILLIP STREET ALONG ALEX	KANDRA STREET INTO THE TAXI RANK AND
	SETTING DOWN	AND PICKING UP PASSENGERS:		
	STREET INTO 1 2.NARROWTEX	INTO LOSKOP ROAD. TO BROOMCLIFFE ROAD. TO BANK ROAD.	ITO ALEXANDRA	
12.18	FROM APPROVE WAY. UP TO WE		ND TURN LEFT INTO P29 NTABAMHLOPHE RC TIN ROAD, HELLET ROAD, RICHMOND ROAD, v VARD ROUTE IN REVERSE.	
12.19	FROM APPROVE STREET, LEFT II ROAD, PROCEE REVERSE ROUT ALTERNATIVE B FROM KHWEZI U STRAIGHT TILL	NTO ALBERT STREET DROP/PICK ALONG D STRAIGHT THEN RIGHT UNNAMED ROA 'ES TO ESTCOURT TAXI RANK. ACKWARD ROUTE: JNNMAED ROADS WITH PASSENGERS INT	LEFT LORNE STREET CROSSING THE BRIDGE D TO KHWEZI DROPPING OFF PASSENGERS /	AND PICKING UP PASSENGERS ALONG ROAD IN

		transport		GAZETTE
Q.		Department:		LGKZNG47-2023-FEB
~		Transport Province of KwaZulu-Natal		REGION: ALL
1)	Application Num	nber: APP0151036	2)	Gazette Number: LGKZNG47-2023-FEB
<b>'</b>	Applicant: LN M. ID NO. 67061405 Association: ES		4)	Applicant Address: PO. BOX 628 ESTCOURT 3310
	Existing Licence ID NO. NOT APP	Bilder: NOT APPLICABLE LICABLE	6)	Existing Licence Holder Address: NOT APPLICABLE
7)	Type of applicat	ion: NEW OPERATING LICENCE	8)	Operating Licence Number: NOTAVAILABLE
9)	Vehicle Type: M	INIBUS	10)	1 X 15 (SEATED) + 0 (STANDING)
11)	Region: UTHUK	ELA		
12.1	2202EK2202EN00	0050211 - WEMBEZI TO ESCOURT		
	Q. DEPO, FIVE R OFFLOADING TU	OOM, NKWEZELA, TURN LEFT TO LOCKSLOY, NEWLANDS,	LOADING ROAD, H	ND WEMBEZI RANK, INTO LONGHOMES, MAHHASHINI, KHWEZI, V. 3 AND OFFLOADING AND TURN INTO C SECTION LOADING AND ELLET ROAD, CONNOR STREET AND TURN LEFT INTO ALEXANDRA DRWARD ROUTE IN REVERSE.
	ALTERNATIVE R	OUTE		
		AMHLOPHE ROAD, INTO HARRY MILLER ROAD, SUBWAY R REET INTO TAXI RANK. OFFLOADING, LOADING AND RETUF		
	SETTING DOWN	AND PICKING UP PASSENGERS:		
	2. NARROWTEX		STREET	INTO TAXI RANK.
12.2	2202EN2202DR1	0050199 - HLATHIKHULU TO MOOI RIVER		
	ROUTE IN REVE	RSE.		1001 RIVER TAXI RANK AND RETURN ALONG THE FORWARD
12.3	PASSENGERS E	N ROUTE.	IT WITHI	N THE PROVINCE KZN ONLY. NO PICKING OR SETTING DOWN OF
12.4	FROM APPROVE			TO R103, INTO LORNE STREET, INTO HARDING STREET, INTO RN ALONG THE FORWARD ROUTE IN REVERSE (SUBJECT TO
	ALTERNATIVE ROUTE. FROM APPROVED TAXI RANK IN FRERE, TURN RIGHT INTO R103, INTO LORNE STREET, INTO HARDING STREET, TURN INTO ALEXANDRA STREET INTO APPROVED TAXI RANK IN ALEXANDRA STREET AND RETURN ALONG FORWARD ROUTE IN REVERSE. SETTING DOWN AND PICKING UP PASSENGERS. 1. BACON FACTORY ROAD R103 INTO CONNOR STREET INTO ALEXANDRA STREET INTO TAXI RANK. 2. NARROWTEX INTO LOSKOP ROAD. 3. MASONITE INTO BROOMCLIFFE ROAD. 4. MASONITE INTO BANK ROAD. 5. MOSALC INTO BANK ROAD.			
12.5	FROM APPROVE PROCEED ALON	G P29 OFFLOADING, PASS SHAYAMOYA, NEWLANDS, LOCI ID ROAD, CONNOR STREET, TURN LEFT TO ALEXANDRA S	KSLOY, V	DADING TOWARDS ESCOURT PASS UMTSHEZI HIGH SCHOOL, VEMBEZI TOWNSHIP ALONG P29 INTO MARTIN ROAD, HELLET ITO TAXI RANK OFFLOAD AND LOAD AND RETURN ALONG
	ALTERNATIVE R FROM P29 INTO	OUTE HARRY MILLER ROAD, ALBERT STREET, INTO PHILLIP STR		) ALONG ALEXANDRA STREET, INTO TAXI RANK.
12.6	FROM APPROVE	0050183 - ESTCOURT TO MABHALONINI ED TAXI RANK IN MABHALONINI, INTO AND ALONG R103, INT LEXANDRA STREET, INTO ALEXANDRA STREET TAXI RANK		MOND ROAD, LEFT INTO ALBERT STREET, RIGHT INTO PHILLIP TURN ALONG THE FORWARD ROUTE IN REVERSE.
12.7	FROM APPROVE	0050184 - ESIGODLWENI TO ESTCOURT ID TAXI RANK IN ESIGODLWENI, INTO R17, INTO AND ALON LEXANDRA TAXI RANK AND RETURN ALONG FORWARD RC		NTO LORNE STREET, INTO HARDING STREET, INTO ALEXANDRA REVERSE.

		transport		GAZETTE		
2		Department:				
		Transport Province of KwaZulu-Nata		REGION: ALL		
	Survey Survey					
12.8		00050198 - HLATHIKHULU TO ESCOUR				
	POLICE STATIO ROAD, RICHMO IN REVERSE. OR	N, TURN TO P29 LOADING ALONG THE ND ROAD, CONNOR STREET, TURN LE	C1326, INTO P391, ALONG D1240, PROCEED ALON E ROUTE UP DUTCH GOODHOME, OFFLOADING ON ET INTO ALEXANDRA STREET INTO TAXI RANK ESC INTO R103, INTO DRUMMOND ROAD, INTO ALBER	NLY ALONG P29 INTO MARTIN ROAD, HELLET COURT AND RETURN ALONG FORWARD ROUTE		
	ALEXANDRA ST OR	REET RANK ESCOURT, DIRECT AND F				
		IDRA STREET INTO TAXI RANK ESCOL				
	FROM APPROV		P28 JOIN P379, PASSING KWADLAMINI, KWANDAB/ IP STREET, ALEXANDRA STREET, INTO TAXI RANK			
	SETTING DOWN	AND PICKING UP PASSENGERS:				
	2. NARROWTEX 3. MASONITE IN	( INTO LOSKOP ROAD; ITO BROOMCLIFFE ROAD; ITO BANK ROAD; AND	ET INTO ALEXANDRA STREET INTO TAXI RANK.			
12.9	2202EN2202EN0	00050200 - ESCOURT TO HOSPITAL.				
			S STREET, LEFT INTO ALBERT STREET, RIGHT INTO G R103, INTO LORNE STREET, INTO HARDING STRI			
	OR					
	ESCOURT TAXI FORWARD ROU	RANK INTO ALEXANDRA STREET, LEF ITE IN REVERSE.	T INTO HARDING STREET, INTO THE R103 AND PF	ROCEED TO COLITA AND RETURN ALONG THE		
12.10	2202EN2202EN0	00050201 - ESCOURT HOSTEL TO ESC	OURT			
	DRUMMOND RC		ET, RIGHT INTO HARDING STREET, LEFT INTO ALB R103, LEFT INTO KEMPS ROAD AND PROCEED TO			
12.11	FROM APPROV	IE ROAD, OFFLOADING ONLY, PASS SI	NI P379 LOADING AND OFFLOADING INTO EMTSHEZI HAYAMOYA, NEWLANDS, LOCKSLOY AND WEMBEZ O ALEXANDRA STREET INTO TAXI RANK AND RET	ZI, INTO MARTIN ROAD, HELLET ROAD,		
		) HARRY MILLER ROAD, SUBWAY ROA .OADING AND RETURN.	D, ALBERT STREET, PHILLIP STREET, ALONG ALE	KANDRA STREET INTO TAXI RANK		
		HARRY MILLER ROAD, SUBWAY ROA OADING AND RETURN.	D, ALBERT STREET, PHILLIP STREET, ALONG ALE	KANDRA STREET INTO TAXI RANK		
12.12	FROM MHUBHE AND TURN RIGH TURN LEFT INTO FROM MHUBHE	HT INTO P29 NTABAMHLOPHE ROAD, ( O ALEXANDRA STREET INTO TAXI RAI NI ALONG P17, DALTON, LOADING AN	ND OFFLOADING ALONG THE WAY. PASS GREYST DFFLOADING, INTO MARTIN ROAD, HELLET ROAD, NK AND RETURN ALONG THE FORWARD ROUTE IN D OFFLOADING ALONG THE WAY, PASS GREYSTO STREET, AND TURN LEFT INTO ALEXANDRA STRE	RICHMOND ROAD, CONNOR STREET, AND REVERSE. NE, BLUE HAZE, INTO P29 NTABAMHLOPHE		
		HARRY MILLER ROAD, RIGHT INTO S THE TAXI RANK AND RETURN.	UBWAY ROAD, RIGHT INTO ALBERT STREET, LEFT	INTO PHILLIP STREET, INTO ALEXANDRA		
	FROM P29. INTO AND RETURN.	D HARY MILLER ROAD, INTO SUBWAY	ROAD, INTO ALBERT STREET INTO PHILLIPS STRE	ET INTO ALEXANDRA STREET INTO TAXI RANK		
12.13	2202EN2202EN0	00050205 - MDWEBU TO ESCOURT				
	LOCHSLOY, WE		ALONG D1382, LEFT INTO P29, PASS EMTSHEZI HI( ROAD, RICHMOND ROAD, CONNOR STREET, LEFT			
12.14	2202EN2202EN0	00050206 - PHAPHAKHULU TO ESCOUF	RT			
	LOADING AND (	OFFLOADING AND TURN RIGHT INTO F	O SAGITTARIUS AVENUE, PHAPHAKHULU INTO R74 R74, INTO R103, INTO LORNE STREET, INTO HARDI DING, LOADING AND RETURN ALONG THE FORWAF	NG STREET AND TURN RIGHT INTO		

		<b>transport</b> Department: Transport Province of KwaZulu-Natal	GAZETTE LGKZNG47-2023-FEB REGION: ALL
12.15	FROM APPROVE	FFLOADING, PASS SHAYAMOYA, NEWLANI	DSHI, INTO SHAYAMOYA A, INTO SHAYAMOYA B , RIGHT INTO P29, NTABAMHLOPHE ROAD, IS, LOCHSLOY, WEMBEZI, OFFLOADING ONLY,
		DAD, INTO HELLET ROAD, RICHMOND ROAD RETURN ALONG THE FORWARD ROUTE IN R	, CONNOR STREET, INTO ALEXANDRA STREET INTO THE TAXI RANK. OFFLOADING, EVERSE.
	ALTERNATIVE R	OUTE	
		HARRY MILLER ROAD, SUBWAY ROAD, ALE THE FORWARD ROUTE IN REVERSE.	ERT STREET, ALONG ALEXANDRA STREET INTO THE TAXI RANK AND
	SETTING DOWN	AND PICKING UP PASSENGERS:	
	STREET INTO 1 2.NARROWTEX	INTO LOSKOP ROAD. TO BROOMCLIFFE ROAD. TO BANK ROAD.	DALEXANDRA
12.16	FROM APPROVE SCHOOL, INTO HELLET ROAD, I	P29, NTABAMHLOPHE ROAD, OFFLOADING	MHLUNGWINI, SCHOOL, A 1416, LOADING AND OFFLOADING INTO EMTSHEZI HIGH DNLY PASS SHAYAMOYA, NEWLANDS, LOCKSLOY, WEMBEZI INTO A MARTIN ROAD, JRN LEFT INTO ALEXANDRA STREET INTO THE TAXI RANK, OFFLOADING AND LOADING
	ALTERNATIVE FROM P29 INTO AND RETURN.	HARRY MILLER ROAD, SUBWAY ROAD, ALE	ERT STREET ALONG ALEXANDRA STREET, INTO THE TAXI RANK, OFFLOADING, LOADING
12.17	2202EN2202EN0	0050210 - SOBABILI TO ESCOURT	
	EMTSHEZI HIGH	SCHOOL, SHAYAMOYA, NEWLANDS, LOCH	G D1241, LEFT INTO P29 NTABAMHLOPHE ROAD LOADING AND OFFLOADING. PASS SLOY, WEMBEZI INTO MARTIN ROAD, HELLET O ALEXANDRA STREET INTO THE TAXI RANK AND RETURN ALONG THE FORWARD ROUTE
	ALTRERANTIVE	ROUTE	
	FROM P29 INTO RETURN.	HARRY MILLER ROAD, SUBWAY ROAD, ALE	ERT STREET, PHILLIP STREET ALONG ALEXANDRA STREET INTO THE TAXI RANK AND
	SETTING DOWN	AND PICKING UP PASSENGERS:	
	STREET INTO 1	ORY ROAD R103 INTO CONNOR STREET INT IAXI RANK. INTO LOSKOP ROAD.	DALEXANDRA
		O BROOMCLIFFE ROAD. O BANK ROAD.	
12.18		0050216 - ESTCOURT TO FORDEVILLE.	
	AVENUE, STRAI	GHT TO 8TH AVENUE, LEFT TO 9TH AVENUE	G STREET, LEFT BOUGINVILLEA AND TURN RIGHT INTO 1ST AVENUE STRAIGHT TO 5TH , LEFT TO 6TH AVENUE, RIGHT TO 4TH AVENUE, LEFT TO 3RD AVENUE STREET, LEFT SK TO HIBISCUS AVENUES, LEFT INTO CANNA AVENUE, PASS THE FORDEVILLE HALL TO FORWARD ROUTE IN REVERSE
12.19	2202EN2203BL10050215 - ESTCOURT TO ZWELISHA: FROM APPROVED TAXI RANK IN ZWELITSHA LOCATION AND TURN LEFT INTO P29 NTABAMHLOPHE ROAD LOADING AND OFFLOADING ALONG THE WAY. UP TO WEMBEZI, PROCEED ALONG P29, INTO MARTIN ROAD, HELLET ROAD, RICHMOND ROAD, CONNOR STREET ,TURN INTO ALEXANDRA STREET INTO TAXI RANK AND RETURN ALONG THE FORWARD ROUTE IN REVERSE.		
12.20	FROM APPROVE STREET, LEFT II ROAD, PROCEE REVERSE ROUT ALTERNATIVE B FROM KHWEZI	NTO ALBERT STREET DROP/PICK ALONG LE D STRAIGHT THEN RIGHT UNNAMED ROAD 'ES TO ESTCOURT TAXI RANK. ACKWARD ROUTE: JNNMAED ROADS WITH PASSENGERS INTC	ERS TURN RIGHT INTO ALEXANDRA STREET CROSSING ROBOTS TURN RIGHT PATERSON FT LORNE STREET CROSSING THE BRIDGE DROP/PICK PROCEED, TURN LEFT KEMPS TO KHWEZI DROPPING OFF PASSENGERS AND PICKING UP PASSENGERS ALONG ROAD IN LEFT KEMPS ROAD, TURN RIGHT R103 CROSSING THE BRIDGE BECOMES LORNE STREET GHT PHILIP STREET THEN RIGHT INTO APPROVED TAXI RANK IN ESTCOURT
		KING PASSENGERS.	

		transport		
2		transport Department:		GAZETTE
1		Transport		LGKZNG47-2023-FEB
		Province of KwaZulu-Natal		REGION: ALL
1)	Application Num	nber: APP0151037	2)	Gazette Number: LGKZNG47-2023-FEB
	Applicant: PC M ID NO. 69090555		4)	Applicant Address: P.O BOX 793
		TCOURT DISTRICT TAXI ASSOCIATION		ESTCOURT 3310
5)	Existing Licence ID NO. NOT APP	• Holder: NOT APPLICABLE LICABLE	6)	Existing Licence Holder Address: NOT APPLICABLE
7)	Type of applicat	ion: NEW OPERATING LICENCE	8)	Operating Licence Number: NOTAVAILABLE
9)	Vehicle Type: M	INIBUS	10)	1 X 15 (SEATED) + 0 (STANDING)
11)	Region: UTHUK	ELA		
12.1	2202EK2202EN00	0050211 - WEMBEZI TO ESCOURT		
	FROM APPROVED TAXI RANK IN WEMBEZI TO APPROVED TAXI RANK IN ESCOURT AND WEMBEZI RANK, INTO LONGHOMES, MAHHASHINI, KHWEZI, V. Q. DEPO, FIVE ROOM, NKWEZELA, TURN LEFT TO LOCKSLOY, NEWLANDS, LOADING AND OFFLOADING AND TURN INTO C SECTION LOADING AND OFFLOADING TURN RIGHT INTO P29 NTABAMHLOPHE ROAD INTO MARTIN ROAD, HELLET ROAD, CONNOR STREET AND TURN LEFT INTO ALEXANDRA STREET INTO TAXI RANK, OFFLOADING AND LOADING AND RETURN ALONG THE FORWARD ROUTE IN REVERSE.			G AND OFFLOADING AND TURN INTO C SECTION LOADING AND ELLET ROAD, CONNOR STREET AND TURN LEFT INTO ALEXANDRA
	ALTERNATIVE R	OUTE		
		AMHLOPHE ROAD, INTO HARRY MILLER ROAD, SUBWAY I REET INTO TAXI RANK. OFFLOADING, LOADING AND RETU		
	SETTING DOWN	AND PICKING UP PASSENGERS:		
	2. NARROWTEX		A STREET	INTO TAXI RANK.
12.2	2202EN2202DR1	0050199 - HLATHIKHULU TO MOOI RIVER		
	FROM HLATHIKH ROUTE IN REVE		. X. 0088 I	1001 RIVER TAXI RANK AND RETURN ALONG THE FORWARD
12.3	2202EN2202EN00 PASSENGERS E		NT WITHI	N THE PROVINCE KZN ONLY. NO PICKING OR SETTING DOWN OF
12.4	FROM APPROVE ALEXANDRA STF RESTRICTION N	REET TO APPROVED TAXI RANK IN ALEXANDRA STREET A UMBER 5, PICKING UP AND SETTING DOWN ENROUTE).		TO R103, INTO LORNE STREET, INTO HARDING STREET, INTO RN ALONG THE FORWARD ROUTE IN REVERSE (SUBJECT TO
	APPROVED TAX		WARD RC	
	2. NARROWTEX	INTO LOSKOP ROAD. FO BROOMCLIFFE ROAD. FO BANK ROAD.		
12.5	FROM APPROVE PROCEED ALON	G P29 OFFLOADING, PASS SHAYAMOYA, NEWLANDS, LOO ID ROAD, CONNOR STREET, TURN LEFT TO ALEXANDRA \$	CKSLOY, V	DADING TOWARDS ESCOURT PASS UMTSHEZI HIGH SCHOOL, VEMBEZI TOWNSHIP ALONG P29 INTO MARTIN ROAD, HELLET ITO TAXI RANK OFFLOAD AND LOAD AND RETURN ALONG
	ALTERNATIVE R FROM P29 INTO	OUTE HARRY MILLER ROAD, ALBERT STREET, INTO PHILLIP STI	REET ANI	D ALONG ALEXANDRA STREET, INTO TAXI RANK.
12.6	2202EN2202EN0050183 - ESTCOURT TO MABHALONINI, FROM APPROVED TAXI RANK IN MABHALONINI, INTO AND ALONG R103, INTO DRUMMOND ROAD, LEFT INTO ALBERT STREET, RIGHT INTO PHILLIP STREET, INTO ALEXANDRA STREET, INTO ALEXANDRA STREET TAXI RANK AND RETURN ALONG THE FORWARD ROUTE IN REVERSE.			

		transport Department:	GAZETTE LGKZNG47-2023-FEB
	AND AND AND AND AND AND AND AND AND AND	Transport <b>Province of KwaZulu-Natal</b>	REGION: ALL
12.7	2202EN2202EN	00050198 - HLATHIKHULU TO ESCOURT	
	POLICE STATIC ROAD, RICHMC IN REVERSE. OR	DN, TURN TO P29 LOADING ALONG THE RO NID ROAD, CONNOR STREET, TURN LET IN	26, INTO P391, ALONG D1240, PROCEED ALONG P28-9 VIA NHLALAKAHLE NTABAMHLOPHE UTE UP DUTCH GOODHOME, OFFLOADING ONLY ALONG P29 INTO MARTIN ROAD, HELLET TO ALEXANDRA STREET INTO TAXI RANK ESCOURT AND RETURN ALONG FORWARD ROUTE
		/ED TAXI RANK IN HLATHIKHULU P170, INT( TREET RANK ESCOURT, DIRECT AND RETU	) R103, INTO DRUMMOND ROAD, INTO ALBERT STREET INTO HARDING STREET, INTO JRN .
	FROM APPROV	/ED TAXI RANK IN HLATHIKHULU P171 INTO NDRA STREET INTO TAXI RANK ESCOURT /	R103, INTO P29, HARRY MILLER ROAD, SUBWAY ROAD, ALBERT STREET, PHILLIP STREET, AND RETURN.
			JOIN P379, PASSING KWADLAMINI, KWANDABA, JOIN P29, PROCEED TO HARRY MILLER REET, ALEXANDRA STREET, INTO TAXI RANK ESCOURT. OFFLOADING, LOADING AND
	SETTING DOW	N AND PICKING UP PASSENGERS:	
	2. NARROWTEX 3. MASONITE IN	X INTO LOSKOP ROAD; NTO BROOMCLIFFE ROAD; NTO BANK ROAD; AND	NTO ALEXANDRA STREET INTO TAXI RANK.
12.8	2202EN2202EN	00050200 - ESCOURT TO HOSPITAL.	
			REET, LEFT INTO ALBERT STREET, RIGHT INTO DRUMMOND ROAD, INTO LORNE STREET 03, INTO LORNE STREET, INTO HARDING STREET, INTO ALEXANDRA STREET INTO THE TAXI
	OR		
		I RANK INTO ALEXANDRA STREET, LEFT IN JTE IN REVERSE.	TO HARDING STREET, INTO THE R103 AND PROCEED TO COLITA AND RETURN ALONG THE
12.9	2202EN2202EN	00050201 - ESCOURT HOSTEL TO ESCOUR	т
	DRUMMOND R		NGHT INTO HARDING STREET, LEFT INTO ALBERT STREET, INTO EXTENSION ROAD, INTO 3, LEFT INTO KEMPS ROAD AND PROCEED TO THE HOSTEL TAXI RANK AND RETURN ALONG
12.10	FROM APPROV	HE ROAD, OFFLOADING ONLY, PASS SHAY	LOADING AND OFFLOADING INTO EMTSHEZI HIGH SCHOOL AND TURN RIGHT INTO P29 AMOYA, NEWLANDS, LOCKSLOY AND WEMBEZI, INTO MARTIN ROAD, HELLET ROAD, EXANDRA STREET INTO TAXI RANK AND RETURN THE FORWARD ROUTE IN REVERSE.
		D HARRY MILLER ROAD, SUBWAY ROAD, AI LOADING AND RETURN.	BERT STREET, PHILLIP STREET, ALONG ALEXANDRA STREET INTO TAXI RANK
		D HARRY MILLER ROAD, SUBWAY ROAD, AI LOADING AND RETURN.	BERT STREET, PHILLIP STREET, ALONG ALEXANDRA STREET INTO TAXI RANK
12.11	FROM MHUBHE AND TURN RIG TURN LEFT INT FROM MHUBHE	HT INTO P29 NTABAMHLOPHE ROAD, OFFL O ALEXANDRA STREET INTO TAXI RANK A ENI ALONG P17, DALTON, LOADING AND OF	OFFLOADING ALONG THE WAY. PASS GREYSTONE, HILTON FARM, WEMBEZI OFFLOADING OADING, INTO MARTIN ROAD, HELLET ROAD, RICHMOND ROAD, CONNOR STREET, AND ND RETURN ALONG THE FORWARD ROUTE IN REVERSE. FLOADING ALONG THE WAY, PASS GREYSTONE, BLUE HAZE, INTO P29 NTABAMHLOPHE EET, AND TURN LEFT INTO ALEXANDRA STREET, INTO TAXI RANK, OFFLOADING, LOADING
		D HARRY MILLER ROAD, RIGHT INTO SUBW THE TAXI RANK AND RETURN.	AY ROAD, RIGHT INTO ALBERT STREET, LEFT INTO PHILLIP STREET, INTO ALEXANDRA
	FROM P29. INT AND RETURN.	O HARY MILLER ROAD, INTO SUBWAY ROA	D,INTO ALBERT STREET INTO PHILLIPS STREET INTO ALEXANDRA STREET INTO TAXI RANK
12.12	2202EN2202EN	00050205 - MDWEBU TO ESCOURT	
	LOCHSLOY, WE		NG D1382, LEFT INTO P29, PASS EMTSHEZI HIGH SCHOOL, SHAYAMOYA, NEWLANDS, D, RICHMOND ROAD, CONNOR STREET, LEFT INTO ALEXANDRA STREET, INTO TAXI RANK
12.13	2202EN2202EN	00050206 - PHAPHAKHULU TO ESCOURT	
	LOADING AND	OFFLOADING AND TURN RIGHT INTO R74, I	GITTARIUS AVENUE, PHAPHAKHULU INTO R74, WEENEN ROAD AND LEFT TO ESIGODLWENI, INTO R103, INTO LORNE STREET, INTO HARDING STREET AND TURN RIGHT INTO LOADING AND RETURN ALONG THE FORWARD ROUTE IN REVERSE.

		<b>transport</b> Department: Transport Province of KwaZulu-Natal		GAZETTE LGKZNG47-2023-FEB REGION: ALL
12.14	FROM APPROVE LOADING AND C INTO MARTIN RO	FFLOADING, PASS SHAYAMOYA, NEWLA	NDS, LOCHSLOY, WEMBEZI, OFFLOADING ON AD, CONNOR STREET, INTO ALEXANDRA STRI	YA B , RIGHT INTO P29, NTABAMHLOPHE ROAD, LY, EET INTO THE TAXI RANK. OFFLOADING,
			LBERT STREET, ALONG ALEXANDRA STREET	INTO THE TAXI RANK AND
	1.BACON FACTO STREET INTO 1 2.NARROWTEX	INTO LOSKOP ROAD. TO BROOMCLIFFE ROAD. TO BANK ROAD.	ITO ALEXANDRA	
12.15	FROM APPROVE SCHOOL, INTO HELLET ROAD, F	P29, NTABAMHLOPHE ROAD, OFFLOADIN	A, MHLUNGWINI SCHOOL, A 1416, LOADING A G ONLY PASS SHAYAMOYA, NEWLANDS, LOC TURN LEFT INTO ALEXANDRA STREET INTO 1 2.	KSLOY, WEMBEZI INTO A MARTIN ROAD,
	ALTERNATIVE FROM P29 INTO AND RETURN.	HARRY MILLER ROAD, SUBWAY ROAD, A	LBERT STREET ALONG ALEXANDRA STREET,	INTO THE TAXI RANK, OFFLOADING, LOADING
12.16	FROM APPROVE EMTSHEZI HIGH	SCHOOL, SHAYAMOYA, NEWLANDS, LOC	NG D1241, LEFT INTO P29 NTABAMHLOPHE R HSLOY, WEMBEZI INTO MARTIN ROAD, HELLE NTO ALEXANDRA STREET INTO THE TAXI RAM	OAD LOADING AND OFFLOADING. PASS ET VK AND RETURN ALONG THE FORWARD ROUTE
	ALTRERANTIVE FROM P29 INTO RETURN.		LBERT STREET, PHILLIP STREET ALONG ALE>	KANDRA STREET INTO THE TAXI RANK AND
	SETTING DOWN			
	STREET INTO 1 2.NARROWTEX	INTO LOSKOP ROAD. TO BROOMCLIFFE ROAD. TO BANK ROAD.	IIO ALEXANDRA	
12.17	FROM APPROVE WAY. UP TO WE		ND TURN LEFT INTO P29 NTABAMHLOPHE RC TIN ROAD, HELLET ROAD, RICHMOND ROAD, VARD ROUTE IN REVERSE.	
12.18	FROM APPROVE STREET, LEFT II ROAD, PROCEE REVERSE ROUT ALTERNATIVE B FROM KHWEZI U STRAIGHT TILL	NTO ALBERT STREET DROP/PICK ALONG D STRAIGHT THEN RIGHT UNNAMED ROA 'ES TO ESTCOURT TAXI RANK. ACKWARD ROUTE: JNNMAED ROADS WITH PASSENGERS IN'	LEFT LORNE STREET CROSSING THE BRIDGE D TO KHWEZI DROPPING OFF PASSENGERS /	AND PICKING UP PASSENGERS ALONG ROAD IN

		transport		GAZETTE
5		Department: Transport		LGKZNG47-2023-FEB
~	State State	Province of KwaZulu-Natal		REGION: ALL
1)	Application Num	nber: APP0151038	2)	Gazette Number: LGKZNG47-2023-FEB
<sup>*</sup>	Applicant: PC M D NO. 69090555 Association: ES		4)	Applicant Address: P.O BOX 793 ESTCOURT 3310
	Existing Licence D NO. NOT APP	• Holder: NOT APPLICABLE LICABLE	6)	Existing Licence Holder Address: NOT APPLICABLE
7) .	Type of applicat	ion: NEW OPERATING LICENCE	8)	Operating Licence Number: NOTAVAILABLE
9) '	Vehicle Type: M	INIBUS	10)	1 X 15 (SEATED) + 0 (STANDING)
11)	Region: UTHUK	ELA		
12.1	2202EK2202EN00	0050211 - WEMBEZI TO ESCOURT		
	FROM APPROVED TAXI RANK IN WEMBEZI TO APPROVED TAXI RANK IN ESCOURT AND WEMBEZI RANK, INTO LONGHOMES, MAHHASHINI, KHWEZI, V. Q. DEPO, FIVE ROOM, NKWEZELA, TURN LEFT TO LOCKSLOY, NEWLANDS, LOADING AND OFFLOADING AND TURN INTO C SECTION LOADING AND OFFLOADING TURN RIGHT INTO P29 NTABAMHLOPHE ROAD INTO MARTIN ROAD, HELLET ROAD, CONNOR STREET AND TURN LEFT INTO ALEXANDRA STREET INTO TAXI RANK, OFFLOADING AND LOADING AND RETURN ALONG THE FORWARD ROUTE IN REVERSE.			
	ALTERNATIVE R	OUTE		
		AMHLOPHE ROAD, INTO HARRY MILLER ROAD, SUBWAY I REET INTO TAXI RANK. OFFLOADING, LOADING AND RETU		
	SETTING DOWN	AND PICKING UP PASSENGERS:		
	1. BACON FACTORY ROAD R103 INTO CONNOR STREET INTO ALEXANDRA STREET INTO TAXI RANK. 2. NARROWTEX INTO LOSKOP ROAD. 3. MASONITE INTO BROOMCLIFFE ROAD. 4. MASONITE INTO BANK ROAD. 5. MOSAIC INTO BANK ROAD.			INTO TAXI RANK.
12.2	2202EN2202DR1	0050199 - HLATHIKHULU TO MOOI RIVER		
	ROUTE IN REVE	RSE.		1001 RIVER TAXI RANK AND RETURN ALONG THE FORWARD
12.3	2202EN2202EN0 PASSENGERS E		NT WITHI	I THE PROVINCE KZN ONLY. NO PICKING OR SETTING DOWN OF
12.4	FROM APPROVE			TO R103, INTO LORNE STREET, INTO HARDING STREET, INTO RN ALONG THE FORWARD ROUTE IN REVERSE (SUBJECT TO
	APPROVED TAXI SETTING DOWN 1. BACON FACTO	ED TAXI RANK IN FRERE, TURN RIGHT INTO R103, INTO LO I RANK IN ALEXANDRA STREET AND RETURN ALONG FOR AND PICKING UP PASSENGERS. DRY ROAD R103 INTO CONNOR STREET INTO ALEXANDRA	WARD RC	
12.5	2202EN2202EN00050182 - DUTCH GOODHOME - ESTCOURT FROM APPROVED TAXI RANK IN D1246, DUTCH GOODHOME TURN RIGHT TO P29 LOADING TOWARDS ESCOURT PASS UMTSHEZI HIGH SCHOOL, PROCEED ALONG P29 OFFLOADING, PASS SHAYAMOYA, NEWLANDS, LOCKSLOY, WEMBEZI TOWNSHIP ALONG P29 INTO MARTIN ROAD, HELLET ROAD, RICHMOND ROAD, CONNOR STREET, TURN LEFT TO ALEXANDRA STREET INTO TAXI RANK OFFLOAD AND LOAD AND RETURN ALONG FORWARD ROUTE IN REVERSE.			
	ALTERNATIVE R FROM P29 INTO	OUTE HARRY MILLER ROAD, ALBERT STREET, INTO PHILLIP STI	REET AND	) ALONG ALEXANDRA STREET, INTO TAXI RANK.
12.6	2202EN2202EN00 FROM APPROVE STREET, INTO A	0050183 - ESTCOURT TO MABHALONINI ED TAXI RANK IN MABHALONINI, INTO AND ALONG R103, IN LEXANDRA STREET, INTO ALEXANDRA STREET TAXI RAN	ITO DRUN	MOND ROAD, LEFT INTO ALBERT STREET, RIGHT INTO PHILLIP
12.7	2202EN2202EN00050184 - ESIGODLWENI TO ESTCOURT FROM APPROVED TAXI RANK IN ESIGODLWENI, INTO R17, INTO AND ALONG R103, INTO LORNE STREET, INTO HARDING STREET, INTO ALEXANDRA STREET, INTO ALEXANDRA TAXI RANK AND RETURN ALONG FORWARD ROUTE IN REVERSE.			

		transport		0 A 7 F T F
2		transport		GAZETTE
1		Department: Transport		LGKZNG47-2023-FEB
	State - State	Province of KwaZulu-Natal		REGION: ALL
12.8	2202EN2202EN	00050198 - HLATHIKHULU TO ESCOURT		
	POLICE STATIC ROAD, RICHMO IN REVERSE. OR	DN, TURN TO P29 LOADING ALONG THE RC ND ROAD, CONNOR STREET, TURN LET IN		NLY ALONG P29 INTO MARTIN ROAD, HELLET COURT AND RETURN ALONG FORWARD ROUTE
	ALEXANDRA ST OR	FREET RANK ESCOURT, DIRECT AND RET		
		'ED TAXI RANK IN HLATHIKHULU P171 INT( NDRA STREET INTO TAXI RANK ESCOURT	) R103, INTO P29, HARRY MILLER ROAD, SUBW AND RETURN.	/AY ROAD, ALBERT STREET, PHILLIP STREET,
	FROM APPROV		JOIN P379, PASSING KWADLAMINI, KWANDAB/ TREET, ALEXANDRA STREET, INTO TAXI RANK	
	SETTING DOWN	N AND PICKING UP PASSENGERS:		
	2. NARROWTEX 3. MASONITE IN	K INTO LOSKOP ROAD; NTO BROOMCLIFFE ROAD; NTO BANK ROAD; AND	NTO ALEXANDRA STREET INTO TAXI RANK.	
12.9	2202EN2202EN	00050200 - ESCOURT TO HOSPITAL.		
			REET, LEFT INTO ALBERT STREET, RIGHT INT( 103, INTO LORNE STREET, INTO HARDING STRI	O DRUMMOND ROAD, INTO LORNE STREET EET, INTO ALEXANDRA STREET INTO THE TAXI
	OR			
		I RANK INTO ALEXANDRA STREET, LEFT IN JTE IN REVERSE.	ITO HARDING STREET, INTO THE R103 AND PF	OCEED TO COLITA AND RETURN ALONG THE
12.10	2202EN2202EN	00050201 - ESCOURT HOSTEL TO ESCOUF	RT	
	DRUMMOND RO		RIGHT INTO HARDING STREET, LEFT INTO ALB 33, LEFT INTO KEMPS ROAD AND PROCEED TO	ERT STREET, INTO EXTENSION ROAD, INTO THE HOSTEL TAXI RANK AND RETURN ALONG
12.11	FROM APPROV	IE ROAD, OFFLOADING ONLY, PASS SHAY	LOADING AND OFFLOADING INTO EMTSHEZI I AMOYA, NEWLANDS, LOCKSLOY AND WEMBEZ LEXANDRA STREET INTO TAXI RANK AND RET	ZI, INTO MARTIN ROAD, HELLET ROAD,
		) HARRY MILLER ROAD, SUBWAY ROAD, A LOADING AND RETURN.	LBERT STREET, PHILLIP STREET, ALONG ALE	XANDRA STREET INTO TAXI RANK
		) HARRY MILLER ROAD, SUBWAY ROAD, A LOADING AND RETURN.	LBERT STREET, PHILLIP STREET, ALONG ALE	XANDRA STREET INTO TAXI RANK
12.12	FROM MHUBHE AND TURN RIGH TURN LEFT INT FROM MHUBHE	HT INTO P29 NTABAMHLOPHE ROAD, OFFI O ALEXANDRA STREET INTO TAXI RANK A ENI ALONG P17, DALTON, LOADING AND OI	DFFLOADING ALONG THE WAY. PASS GREYST LOADING, INTO MARTIN ROAD, HELLET ROAD, IND RETURN ALONG THE FORWARD ROUTE IN FFLOADING ALONG THE WAY, PASS GREYSTO IEET, AND TURN LEFT INTO ALEXANDRA STRE	RICHMOND ROAD, CONNOR STREET, AND I REVERSE. INE, BLUE HAZE, INTO P29 NTABAMHLOPHE
		) HARRY MILLER ROAD, RIGHT INTO SUBV THE TAXI RANK AND RETURN.	VAY ROAD, RIGHT INTO ALBERT STREET, LEFT	INTO PHILLIP STREET, INTO ALEXANDRA
	FROM P29. INTO AND RETURN.	O HARY MILLER ROAD, INTO SUBWAY ROA	AD, INTO ALBERT STREET INTO PHILLIPS STRE	ET INTO ALEXANDRA STREET INTO TAXI RANK
12.13	2202EN2202EN	00050205 - MDWEBU TO ESCOURT		
	LOCHSLOY, WE		NG D1382, LEFT INTO P29, PASS EMTSHEZI HI( D, RICHMOND ROAD, CONNOR STREET, LEFT	
12.14	2202EN2202EN	00050206 - PHAPHAKHULU TO ESCOURT		
	LOADING AND	OFFLOADING AND TURN RIGHT INTO R74,	AGITTARIUS AVENUE, PHAPHAKHULU INTO R74 INTO R103, INTO LORNE STREET, INTO HARDI 6, LOADING AND RETURN ALONG THE FORWAF	

		<b>transport</b> Department: Transport Province of KwaZulu-Natal	GAZETTE LGKZNG47-2023-FEB REGION: ALL
12.15	FROM APPROVE LOADING AND O INTO MARTIN RO	OFFLOADING, PASS SHAYAMOYA, NEWLAN DAD, INTO HELLET ROAD, RICHMOND ROAI	OSHI, INTO SHAYAMOYA A, INTO SHAYAMOYA B , RIGHT INTO P29, NTABAMHLOPHE ROAL DS, LOCHSLOY, WEMBEZI, OFFLOADING ONLY, ), CONNOR STREET, INTO ALEXANDRA STREET INTO THE TAXI RANK. OFFLOADING,
	LOADING AND R	ETURN ALONG THE FORWARD ROUTE IN F	IEVERSE.
	FROM P29 INTO		BERT STREET, ALONG ALEXANDRA STREET INTO THE TAXI RANK AND
	SETTING DOWN	AND PICKING UP PASSENGERS:	
	STREET INTO T 2.NARROWTEX	NTO LOSKOP ROAD. O BROOMCLIFFE ROAD. O BANK ROAD.	O ALEXANDRA
12.16	FROM APPROVE SCHOOL, INTO HELLET ROAD, F	P29, NTABAMHLOPHE ROAD, OFFLOADING	, MHLUNGWINI SCHOOL, A 1416, LOADING AND OFFLOADING INTO EMTSHEZI HIGH ONLY PASS SHAYAMOYA, NEWLANDS, LOCKSLOY, WEMBEZI INTO A MARTIN ROAD, URN LEFT INTO ALEXANDRA STREET INTO THE TAXI RANK, OFFLOADING AND LOADING
	ALTERNATIVE FROM P29 INTO AND RETURN.	HARRY MILLER ROAD, SUBWAY ROAD, ALI	BERT STREET ALONG ALEXANDRA STREET, INTO THE TAXI RANK, OFFLOADING, LOADING
12.17	2202EN2202EN0	0050210 - SOBABILI TO ESCOURT	
	EMTSHEZI HIGH	SCHOOL, SHAYAMOYA, NEWLANDS, LOCH	G D1241, LEFT INTO P29 NTABAMHLOPHE ROAD LOADING AND OFFLOADING. PASS SLOY, WEMBEZI INTO MARTIN ROAD, HELLET TO ALEXANDRA STREET INTO THE TAXI RANK AND RETURN ALONG THE FORWARD ROUT
	ALTRERANTIVE	ROUTE	
	FROM P29 INTO RETURN.	HARRY MILLER ROAD, SUBWAY ROAD, ALI	BERT STREET, PHILLIP STREET ALONG ALEXANDRA STREET INTO THE TAXI RANK AND
	SETTING DOWN	AND PICKING UP PASSENGERS:	
	STREET INTO 1 2.NARROWTEX I	INTO LOSKOP ROAD. O BROOMCLIFFE ROAD. O BANK ROAD.	O ALEXANDRA
12.18	FROM APPROVE WAY. UP TO WE	0050215 - ESTCOURT TO ZWELISHA: ED TAXI RANK IN ZWELITSHA LOCATION AN MBEZI, PROCEED ALONG P29, INTO MART AXI RANK AND RETURN ALONG THE FORW.	D TURN LEFT INTO P29 NTABAMHLOPHE ROAD LOADING AND OFFLOADING ALONG THE N ROAD, HELLET ROAD, RICHMOND ROAD, CONNOR STREET ,TURN INTO ALEXANDRA ARD ROUTE IN REVERSE.
12.19	FROM APPROVE STREET, LEFT IN ROAD, PROCEEI REVERSE ROUT ALTERNATIVE B FROM KHWEZI U STRAIGHT TILL I	NTO ALBERT STREET DROP/PICK ALONG LI D STRAIGHT THEN RIGHT UNNAMED ROAD 'ES TO ESTCOURT TAXI RANK. ACKWARD ROUTE: JNNMAED ROADS WITH PASSENGERS INT(	GERS TURN RIGHT INTO ALEXANDRA STREET CROSSING ROBOTS TURN RIGHT PATERSC FFT LORNE STREET CROSSING THE BRIDGE DROP/PICK PROCEED, TURN LEFT KEMPS TO KHWEZI DROPPING OFF PASSENGERS AND PICKING UP PASSENGERS ALONG ROAD I D LEFT KEMPS ROAD, TURN RIGHT R103 CROSSING THE BRIDGE BECOMES LORNE STREE IGHT PHILIP STREET THEN RIGHT INTO APPROVED TAXI RANK IN ESTCOURT

		<b>transport</b> Department: Transport Province of KwaZulu-Natal		GAZETTE LGKZNG47-2023-FEB REGION: ALL
1)	Application Nun	nber: APP0151040	2)	Gazette Number: LGKZNG47-2023-FEB
	Applicant: SP N ID NO. 79111958 Association: ES		4)	Applicant Address: P.O BOX 1919 ESTCOURT 3310
5)	Existing Licence ID NO. NOT APP	• Holder: NOT APPLICABLE ·LICABLE	6)	Existing Licence Holder Address: NOT APPLICABLE
7)	Type of applicat	ion: NEW OPERATING LICENCE	8)	Operating Licence Number: NOTAVAILABLE
9)	Vehicle Type: M		-, 10)	1 X 15 (SEATED) + 0 (STANDING)
11)	Region: UTHUK	ELA		
12.1	2202EK2202EN0	0050211 - WEMBEZI TO ESCOURT		
	Q. DEPO, FIVE R OFFLOADING TU STREET INTO TA	IOOM, NKWEZELA, TURN LEFT TO LOCKSLOY, NEWLANDS, JRN RIGHT INTO P29 NTABAMHLOPHE ROAD INTO MARTIN I XXI RANK, OFFLOADING AND LOADING AND RETURN ALONG	LOADIN ROAD, H	AND WEMBEZI RANK, INTO LONGHOMES, MAHHASHINI, KHWEZI, V. G AND OFFLOADING AND TURN INTO C SECTION LOADING AND IELLET ROAD, CONNOR STREET AND TURN LEFT INTO ALEXANDRA DRWARD ROUTE IN REVERSE.
	ALTERNATIVE R	OUTE		
		AMHLOPHE ROAD, INTO HARRY MILLER ROAD, SUBWAY RO REET INTO TAXI RANK. OFFLOADING, LOADING AND RETUR		
	SETTING DOWN	AND PICKING UP PASSENGERS:		
	2. NARROWTEX		STREET	INTO TAXI RANK.
12.2	2202EN2202DR1	0050199 - HLATHIKHULU TO MOOI RIVER		
	FROM HLATHIKH ROUTE IN REVE		X. 0088 I	MOOI RIVER TAXI RANK AND RETURN ALONG THE FORWARD
12.3	2202EN2202EN0 PASSENGERS E		T WITHI	N THE PROVINCE KZN ONLY. NO PICKING OR SETTING DOWN OF
12.4	FROM APPROVE ALEXANDRA ST			ITO R103, INTO LORNE STREET, INTO HARDING STREET, INTO IRN ALONG THE FORWARD ROUTE IN REVERSE (SUBJECT TO
	ALTERNATIVE ROUTE. FROM APPROVED TAXI RANK IN FRERE, TURN RIGHT INTO R103, INTO LORNE STREET, INTO HARDING STREET, TURN INTO ALEXANDRA STREET INTO APPROVED TAXI RANK IN ALEXANDRA STREET AND RETURN ALONG FORWARD ROUTE IN REVERSE. SETTING DOWN AND PICKING UP PASSENGERS. 1. BACON FACTORY ROAD R103 INTO CONNOR STREET INTO ALEXANDRA STREET INTO TAXI RANK. 2. NARROWTEX INTO LOSKOP ROAD. 3. MASONITE INTO BROOMCLIFFE ROAD. 4. MASONITE INTO BANK ROAD.			
12.5	2202EN2202EN00050182 - DUTCH GOODHOME - ESTCOURT FROM APPROVED TAXI RANK IN D1246, DUTCH GOODHOME TURN RIGHT TO P29 LOADING TOWARDS ESCOURT PASS UMTSHEZI HIGH SCHOOL, PROCEED ALONG P29 OFFLOADING, PASS SHAYAMOYA, NEWLANDS, LOCKSLOY, WEMBEZI TOWNSHIP ALONG P29 INTO MARTIN ROAD, HELLET ROAD, RICHMOND ROAD, CONNOR STREET, TURN LEFT TO ALEXANDRA STREET INTO TAXI RANK OFFLOAD AND LOAD AND RETURN ALONG FORWARD ROUTE IN REVERSE.			
	ALTERNATIVE R FROM P29 INTO	OUTE HARRY MILLER ROAD, ALBERT STREET, INTO PHILLIP STRE	EET ANI	D ALONG ALEXANDRA STREET, INTO TAXI RANK.
12.6	FROM APPROVE STREET, INTO A	LEXANDRA STREET, INTO ALEXANDRA STREET TAXI RANK		IMOND ROAD, LEFT INTO ALBERT STREET, RIGHT INTO PHILLIP TURN ALONG THE FORWARD ROUTE IN REVERSE.
12.7	FROM APPROVE	0050184 - ESIGODLWENI TO ESTCOURT ED TAXI RANK IN ESIGODLWENI, INTO R17, INTO AND ALONG LEXANDRA TAXI RANK AND RETURN ALONG FORWARD RO		INTO LORNE STREET, INTO HARDING STREET, INTO ALEXANDRA REVERSE.

		<b>transport</b> Department:	GAZETTE LGKZNG47-2023-FEB
		Transport <b>Province of KwaZulu-Natal</b>	REGION: ALL
12.8		00050198 - HLATHIKHULU TO ESCOURT	1
12.0	FROM APPROV	YED TAXI RANK IN HLATHIKHULU INTO C1326, II DN, TURN TO P29 LOADING ALONG THE ROUTE	NTO P391, ALONG D1240, PROCEED ALONG P28-9 VIA NHLALAKAHLE NTABAMHLOPHE UP DUTCH GOODHOME, OFFLOADING ONLY ALONG P29 INTO MARTIN ROAD, HELLET ALEXANDRA STREET INTO TAXI RANK ESCOURT AND RETURN ALONG FORWARD ROUTE
	FROM APPROV	YED TAXI RANK IN HLATHIKHULU P170, INTO R1 IREET RANK ESCOURT, DIRECT AND RETURN	03, INTO DRUMMOND ROAD, INTO ALBERT STREET INTO HARDING STREET, INTO .
	FROM APPROV	YED TAXI RANK IN HLATHIKHULU P171 INTO R10 NDRA STREET INTO TAXI RANK ESCOURT AND	03, INTO P29, HARRY MILLER ROAD, SUBWAY ROAD, ALBERT STREET, PHILLIP STREET, RETURN.
	FROM APPROV		I P379, PASSING KWADLAMINI, KWANDABA, JOIN P29, PROCEED TO HARRY MILLER ET, ALEXANDRA STREET, INTO TAXI RANK ESCOURT. OFFLOADING, LOADING AND
	SETTING DOW	N AND PICKING UP PASSENGERS:	
	2. NARROWTEX 3. MASONITE IN	TORY ROAD R103 INTO CONNOR STREET INTO K INTO LOSKOP ROAD; VTO BROOMCLIFFE ROAD; NTO BANK ROAD; AND D BANK ROAD.	ALEXANDRA STREET INTO TAXI RANK.
12.9	2202EN2202EN	00050200 - ESCOURT TO HOSPITAL.	
			T, LEFT INTO ALBERT STREET, RIGHT INTO DRUMMOND ROAD, INTO LORNE STREET NTO LORNE STREET, INTO HARDING STREET, INTO ALEXANDRA STREET INTO THE TAXI
	OR		
		I RANK INTO ALEXANDRA STREET, LEFT INTO I JTE IN REVERSE.	HARDING STREET, INTO THE R103 AND PROCEED TO COLITA AND RETURN ALONG THE
12.10	2202EN2202EN	00050201 - ESCOURT HOSTEL TO ESCOURT	
	DRUMMOND R		T INTO HARDING STREET, LEFT INTO ALBERT STREET, INTO EXTENSION ROAD, INTO EFT INTO KEMPS ROAD AND PROCEED TO THE HOSTEL TAXI RANK AND RETURN ALONG
12.11	FROM APPROV	HE ROAD, OFFLOADING ONLY, PASS SHAYAMC	NDING AND OFFLOADING INTO EMTSHEZI HIGH SCHOOL AND TURN RIGHT INTO P29 IYA, NEWLANDS, LOCKSLOY AND WEMBEZI, INTO MARTIN ROAD, HELLET ROAD, INDRA STREET INTO TAXI RANK AND RETURN THE FORWARD ROUTE IN REVERSE.
		D HARRY MILLER ROAD, SUBWAY ROAD, ALBE LOADING AND RETURN.	RT STREET, PHILLIP STREET, ALONG ALEXANDRA STREET INTO TAXI RANK
		D HARRY MILLER ROAD, SUBWAY ROAD, ALBE LOADING AND RETURN.	RT STREET, PHILLIP STREET, ALONG ALEXANDRA STREET INTO TAXI RANK
12.12	FROM MHUBHE AND TURN RIG TURN LEFT INT FROM MHUBHE	HT INTO P29 NTABAMHLOPHE ROAD, OFFLOAI O ALEXANDRA STREET INTO TAXI RANK AND I ENI ALONG P17, DALTON, LOADING AND OFFLO	OADING ALONG THE WAY. PASS GREYSTONE, HILTON FARM, WEMBEZI OFFLOADING DING, INTO MARTIN ROAD, HELLET ROAD, RICHMOND ROAD, CONNOR STREET, AND RETURN ALONG THE FORWARD ROUTE IN REVERSE. JADING ALONG THE WAY, PASS GREYSTONE, BLUE HAZE, INTO P29 NTABAMHLOPHE , AND TURN LEFT INTO ALEXANDRA STREET, INTO TAXI RANK, OFFLOADING, LOADING
		D HARRY MILLER ROAD, RIGHT INTO SUBWAY THE TAXI RANK AND RETURN.	ROAD, RIGHT INTO ALBERT STREET, LEFT INTO PHILLIP STREET, INTO ALEXANDRA
	FROM P29. INT AND RETURN.	O HARY MILLER ROAD, INTO SUBWAY ROAD, IN	ITO ALBERT STREET INTO PHILLIPS STREET INTO ALEXANDRA STREET INTO TAXI RANK
12.13	2202EN2202EN	00050205 - MDWEBU TO ESCOURT	
	LOCHSLOY, WE		01382, LEFT INTO P29, PASS EMTSHEZI HIGH SCHOOL, SHAYAMOYA, NEWLANDS, CHMOND ROAD, CONNOR STREET, LEFT INTO ALEXANDRA STREET, INTO TAXI RANK
12.14	2202EN2202EN	00050206 - PHAPHAKHULU TO ESCOURT	
	LOADING AND	OFFLOADING AND TURN RIGHT INTO R74, INTO	TARIUS AVENUE, PHAPHAKHULU INTO R74, WEENEN ROAD AND LEFT TO ESIGODLWENI, D R103, INTO LORNE STREET, INTO HARDING STREET AND TURN RIGHT INTO ADING AND RETURN ALONG THE FORWARD ROUTE IN REVERSE.

		<b>transport</b> Department: Transport	GAZETTE LGKZNG47-2023-FEB
	State State	Province of KwaZulu-Natal	REGION: ALL
12.15	2202EN2202EN0	0050207 - SHAYAMOYA TO ESCOURT.	
	LOADING AND C	FFLOADING, PASS SHAYAMOYA, NEWLA	) BOSHI, INTO SHAYAMOYA A, INTO SHAYAMOYA B , RIGHT INTO P29, NTABAMHLOPHE ROAD, INDS, LOCHSLOY, WEMBEZI, OFFLOADING ONLY, AD, CONNOR STREET, INTO ALEXANDRA STREET INTO THE TAXI RANK. OFFLOADING, I REVERSE.
	ALTERNATIVE R	OUTE	
		HARRY MILLER ROAD, SUBWAY ROAD, A THE FORWARD ROUTE IN REVERSE.	LBERT STREET, ALONG ALEXANDRA STREET INTO THE TAXI RANK AND
	SETTING DOWN	AND PICKING UP PASSENGERS:	
	STREET INTO T 2.NARROWTEX	INTO LOSKOP ROAD. TO BROOMCLIFFE ROAD. TO BANK ROAD.	NTO ALEXANDRA
12.16	FROM APPROVE SCHOOL, INTO HELLET ROAD, I	P29, NTABAMHLOPHE ROAD, OFFLOADIN	3A, MHLUNGWINI SCHOOL, A 1416, LOADING AND OFFLOADING INTO EMTSHEZI HIGH G ONLY PASS SHAYAMOYA, NEWLANDS, LOCKSLOY, WEMBEZI INTO A MARTIN ROAD, TURN LEFT INTO ALEXANDRA STREET INTO THE TAXI RANK, OFFLOADING AND LOADING E.
	ALTERNATIVE FROM P29 INTO AND RETURN.	HARRY MILLER ROAD, SUBWAY ROAD, A	LBERT STREET ALONG ALEXANDRA STREET, INTO THE TAXI RANK, OFFLOADING, LOADING
12.17	2202EN2202EN0	0050210 - SOBABILI TO ESCOURT	
	EMTSHEZI HIGH	SCHOOL, SHAYAMOYA, NEWLANDS, LO	ONG D1241, LEFT INTO P29 NTABAMHLOPHE ROAD LOADING AND OFFLOADING. PASS HSLOY, WEMBEZI INTO MARTIN ROAD, HELLET INTO ALEXANDRA STREET INTO THE TAXI RANK AND RETURN ALONG THE FORWARD ROUTE
	ALTRERANTIVE	ROUTE	
	FROM P29 INTO RETURN.	HARRY MILLER ROAD, SUBWAY ROAD, A	LBERT STREET, PHILLIP STREET ALONG ALEXANDRA STREET INTO THE TAXI RANK AND
	SETTING DOWN	AND PICKING UP PASSENGERS:	
	STREET INTO	ORY ROAD R103 INTO CONNOR STREET I IAXI RANK. INTO LOSKOP ROAD.	NTO ALEXANDRA
		O BROOMCLIFFE ROAD. O BANK ROAD.	
12.18	FROM APPROVE WAY. UP TO WE	0050215 - ESTCOURT TO ZWELISHA: ED TAXI RANK IN ZWELITSHA LOCATION / MBEZI, PROCEED ALONG P29, INTO MAF AXI RANK AND RETURN ALONG THE FOR	ND TURN LEFT INTO P29 NTABAMHLOPHE ROAD LOADING AND OFFLOADING ALONG THE TIN ROAD, HELLET ROAD, RICHMOND ROAD, CONNOR STREET ,TURN INTO ALEXANDRA WARD ROUTE IN REVERSE.
12.19	2202EY2202EN1	0050189 - COLENSO TO ESTCOURT	
	PASS FRERE DI	RECT TO ESTCOURT, ALONG LORNE STR	EORGE STREET, TURN RIGHT INTO R74 AND LEFT INTO R103, AND PROCEED ALONG R103, IEET, INTO HARDING STREET, TURN RIGHT TO ALEXANDRA STREET TAXI RANK.
12.20	FROM APPROVE STREET, LEFT II ROAD, PROCEE REVERSE ROUT ALTERNATIVE B FROM KHWEZI U STRAIGHT TILL	NTO ALBERT STREET DROP/PICK ALONG D STRAIGHT THEN RIGHT UNNAMED RO/ TES TO ESTCOURT TAXI RANK. ACKWARD ROUTE: JNNMAED ROADS WITH PASSENGERS IN HARDING STREET LEFT ALBERT STREET	INGERS TURN RIGHT INTO ALEXANDRA STREET CROSSING ROBOTS TURN RIGHT PATERSON LEFT LORNE STREET CROSSING THE BRIDGE DROP/PICK PROCEED, TURN LEFT KEMPS ID TO KHWEZI DROPPING OFF PASSENGERS AND PICKING UP PASSENGERS ALONG ROAD IN TO LEFT KEMPS ROAD, TURN RIGHT R103 CROSSING THE BRIDGE BECOMES LORNE STREET RIGHT PHILIP STREET THEN RIGHT INTO APPROVED TAXI RANK IN ESTCOURT
	DROPPING/PICk	KING PASSENGERS.	

		transport		GAZETTE
- Gr		Department:		LGKZNG47-2023-FEB
R	MARKANE SAME	Transport Province of KwaZulu-Natal		REGION: ALL
1)	Application Num	<b>iber:</b> APP0151041	2)	Gazette Number: LGKZNG47-2023-FEB
´´ I	Applicant: SP NI D NO. 79111958 Association: ES		4)	Applicant Address: P.O BOX 1919 ESTCOURT 3310
	Existing Licence D NO. NOT APP	• Holder: NOT APPLICABLE LICABLE	6)	Existing Licence Holder Address: NOT APPLICABLE
7) -	Type of applicat	ion: NEW OPERATING LICENCE	8)	Operating Licence Number: NOTAVAILABLE
9) '	Vehicle Type: M	INIBUS	10)	1 X 15 (SEATED) + 0 (STANDING)
,	Region: UTHUK			
12.1	2202EK2202EN00	0050211 - WEMBEZI TO ESCOURT		
	Q. DEPO, FIVE R OFFLOADING TU	OOM, NKWEZELA, TURN LEFT TO LOCKSLOY, NEWLANDS	, LOADING I ROAD, H	AND WEMBEZI RANK, INTO LONGHOMES, MAHHASHINI, KHWEZI, V. 3 AND OFFLOADING AND TURN INTO C SECTION LOADING AND IELLET ROAD, CONNOR STREET AND TURN LEFT INTO ALEXANDRA DRWARD ROUTE IN REVERSE.
	ALTERNATIVE R	OUTE		
		AMHLOPHE ROAD, INTO HARRY MILLER ROAD, SUBWAY F REET INTO TAXI RANK. OFFLOADING, LOADING AND RETU		
	SETTING DOWN	AND PICKING UP PASSENGERS:		
	2. NARROWTEX		STREET	INTO TAXI RANK.
12.2	2202EN2202DR1	0050199 - HLATHIKHULU TO MOOI RIVER		
	ROUTE IN REVE	RSE.		MOOI RIVER TAXI RANK AND RETURN ALONG THE FORWARD
12.3	2202EN2202EN0 PASSENGERS E		NT WITHI	N THE PROVINCE KZN ONLY. NO PICKING OR SETTING DOWN OF
12.4	FROM APPROVE			TO R103, INTO LORNE STREET, INTO HARDING STREET, INTO RN ALONG THE FORWARD ROUTE IN REVERSE (SUBJECT TO
	ALTERNATIVE ROUTE. FROM APPROVED TAXI RANK IN FRERE, TURN RIGHT INTO R103, INTO LORNE STREET, INTO HARDING STREET, TURN INTO ALEXANDRA STREET INTO APPROVED TAXI RANK IN ALEXANDRA STREET AND RETURN ALONG FORWARD ROUTE IN REVERSE. SETTING DOWN AND PICKING UP PASSENGERS. 1. BACON FACTORY ROAD R103 INTO CONNOR STREET INTO ALEXANDRA STREET INTO TAXI RANK. 2. NARROWTEX INTO LOSKOP ROAD. 3. MASONITE INTO BROOMCLIFFE ROAD.			
	4. MASONITE INT 5. MOSAIC INTO			
12.5	FROM APPROVE PROCEED ALON	G P29 OFFLOADING, PASS SHAYAMOYA, NEWLANDS, LOC ID ROAD, CONNOR STREET, TURN LEFT TO ALEXANDRA \$	KSLOY, V	DADING TOWARDS ESCOURT PASS UMTSHEZI HIGH SCHOOL, VEMBEZI TOWNSHIP ALONG P29 INTO MARTIN ROAD, HELLET NTO TAXI RANK OFFLOAD AND LOAD AND RETURN ALONG
	ALTERNATIVE R FROM P29 INTO	OUTE HARRY MILLER ROAD, ALBERT STREET, INTO PHILLIP STF	REET ANI	D ALONG ALEXANDRA STREET, INTO TAXI RANK.
12.6	FROM APPROVE STREET, INTO A	LEXANDRA STREET, INTO ALEXANDRA STREET TAXI RAN		IMOND ROAD, LEFT INTO ALBERT STREET, RIGHT INTO PHILLIP TURN ALONG THE FORWARD ROUTE IN REVERSE.
12.7	FROM APPROVE	0050184 - ESIGODLWENI TO ESTCOURT D TAXI RANK IN ESIGODLWENI, INTO R17, INTO AND ALO1 LEXANDRA TAXI RANK AND RETURN ALONG FORWARD R		NTO LORNE STREET, INTO HARDING STREET, INTO ALEXANDRA REVERSE.

		transport		0 A 7 F T F
2		transport		GAZETTE
1		Department: Transport		LGKZNG47-2023-FEB
	State - State	Province of KwaZulu-Natal		REGION: ALL
12.8	2202EN2202EN	00050198 - HLATHIKHULU TO ESCOURT		
	POLICE STATIC ROAD, RICHMO IN REVERSE. OR	DN, TURN TO P29 LOADING ALONG THE RC ND ROAD, CONNOR STREET, TURN LET IN		NLY ALONG P29 INTO MARTIN ROAD, HELLET COURT AND RETURN ALONG FORWARD ROUTE
	ALEXANDRA ST OR	FREET RANK ESCOURT, DIRECT AND RET		
		'ED TAXI RANK IN HLATHIKHULU P171 INT( NDRA STREET INTO TAXI RANK ESCOURT	) R103, INTO P29, HARRY MILLER ROAD, SUBW AND RETURN.	/AY ROAD, ALBERT STREET, PHILLIP STREET,
	FROM APPROV		JOIN P379, PASSING KWADLAMINI, KWANDAB/ TREET, ALEXANDRA STREET, INTO TAXI RANK	
	SETTING DOWN	N AND PICKING UP PASSENGERS:		
	2. NARROWTEX 3. MASONITE IN	K INTO LOSKOP ROAD; NTO BROOMCLIFFE ROAD; NTO BANK ROAD; AND	NTO ALEXANDRA STREET INTO TAXI RANK.	
12.9	2202EN2202EN	00050200 - ESCOURT TO HOSPITAL.		
			REET, LEFT INTO ALBERT STREET, RIGHT INT( 103, INTO LORNE STREET, INTO HARDING STRI	O DRUMMOND ROAD, INTO LORNE STREET EET, INTO ALEXANDRA STREET INTO THE TAXI
	OR			
		I RANK INTO ALEXANDRA STREET, LEFT IN JTE IN REVERSE.	ITO HARDING STREET, INTO THE R103 AND PF	OCEED TO COLITA AND RETURN ALONG THE
12.10	2202EN2202EN	00050201 - ESCOURT HOSTEL TO ESCOUF	RT	
	DRUMMOND RO		RIGHT INTO HARDING STREET, LEFT INTO ALB 33, LEFT INTO KEMPS ROAD AND PROCEED TO	ERT STREET, INTO EXTENSION ROAD, INTO THE HOSTEL TAXI RANK AND RETURN ALONG
12.11	FROM APPROV	IE ROAD, OFFLOADING ONLY, PASS SHAY	LOADING AND OFFLOADING INTO EMTSHEZI I AMOYA, NEWLANDS, LOCKSLOY AND WEMBEZ LEXANDRA STREET INTO TAXI RANK AND RET	ZI, INTO MARTIN ROAD, HELLET ROAD,
		) HARRY MILLER ROAD, SUBWAY ROAD, A LOADING AND RETURN.	LBERT STREET, PHILLIP STREET, ALONG ALE	XANDRA STREET INTO TAXI RANK
		) HARRY MILLER ROAD, SUBWAY ROAD, A LOADING AND RETURN.	LBERT STREET, PHILLIP STREET, ALONG ALE	XANDRA STREET INTO TAXI RANK
12.12	FROM MHUBHE AND TURN RIGH TURN LEFT INT FROM MHUBHE	HT INTO P29 NTABAMHLOPHE ROAD, OFFI O ALEXANDRA STREET INTO TAXI RANK A ENI ALONG P17, DALTON, LOADING AND OI	DFFLOADING ALONG THE WAY. PASS GREYST LOADING, INTO MARTIN ROAD, HELLET ROAD, IND RETURN ALONG THE FORWARD ROUTE IN FFLOADING ALONG THE WAY, PASS GREYSTO IEET, AND TURN LEFT INTO ALEXANDRA STRE	RICHMOND ROAD, CONNOR STREET, AND I REVERSE. INE, BLUE HAZE, INTO P29 NTABAMHLOPHE
		) HARRY MILLER ROAD, RIGHT INTO SUBV THE TAXI RANK AND RETURN.	VAY ROAD, RIGHT INTO ALBERT STREET, LEFT	INTO PHILLIP STREET, INTO ALEXANDRA
	FROM P29. INTO AND RETURN.	O HARY MILLER ROAD, INTO SUBWAY ROA	AD, INTO ALBERT STREET INTO PHILLIPS STRE	ET INTO ALEXANDRA STREET INTO TAXI RANK
12.13	2202EN2202EN	00050205 - MDWEBU TO ESCOURT		
	LOCHSLOY, WE		NG D1382, LEFT INTO P29, PASS EMTSHEZI HI( D, RICHMOND ROAD, CONNOR STREET, LEFT	
12.14	2202EN2202EN	00050206 - PHAPHAKHULU TO ESCOURT		
	LOADING AND	OFFLOADING AND TURN RIGHT INTO R74,	AGITTARIUS AVENUE, PHAPHAKHULU INTO R74 INTO R103, INTO LORNE STREET, INTO HARDI 6, LOADING AND RETURN ALONG THE FORWAF	

		<b>transport</b> Department: Transport Province of KwaZulu-Natal	GAZETTE LGKZNG47-2023-FEB REGION: ALL
12.15	FROM APPROVE	FFLOADING, PASS SHAYAMOYA, NEWLAND	SHI, INTO SHAYAMOYA A, INTO SHAYAMOYA B , RIGHT INTO P29, NTABAMHLOPHE ROAD, S, LOCHSLOY, WEMBEZI, OFFLOADING ONLY, CONNOR STREET, INTO ALEXANDRA STREET INTO THE TAXI RANK. OFFLOADING,
	LOADING AND R	ETURN ALONG THE FORWARD ROUTE IN R	VERSE.
	FROM P29 INTO		ERT STREET, ALONG ALEXANDRA STREET INTO THE TAXI RANK AND
	SETTING DOWN	AND PICKING UP PASSENGERS:	
	STREET INTO T 2.NARROWTEX	NTO LOSKOP ROAD. O BROOMCLIFFE ROAD. O BANK ROAD.	ALEXANDRA
12.16	FROM APPROVE SCHOOL, INTO HELLET ROAD, F	P29, NTABAMHLOPHE ROAD, OFFLOADING	MHLUNGWINI SCHOOL, A 1416, LOADING AND OFFLOADING INTO EMTSHEZI HIGH INLY PASS SHAYAMOYA, NEWLANDS, LOCKSLOY, WEMBEZI INTO A MARTIN ROAD, RN LEFT INTO ALEXANDRA STREET INTO THE TAXI RANK, OFFLOADING AND LOADING
	ALTERNATIVE FROM P29 INTO AND RETURN.	HARRY MILLER ROAD, SUBWAY ROAD, ALB	ERT STREET ALONG ALEXANDRA STREET, INTO THE TAXI RANK, OFFLOADING, LOADING
12.17	2202EN2202EN0	0050210 - SOBABILI TO ESCOURT	
	EMTSHEZI HIGH	SCHOOL, SHAYAMOYA, NEWLANDS, LOCHS	ED1241, LEFT INTO P29 NTABAMHLOPHE ROAD LOADING AND OFFLOADING. PASS LOY, WEMBEZI INTO MARTIN ROAD, HELLET O ALEXANDRA STREET INTO THE TAXI RANK AND RETURN ALONG THE FORWARD ROUTE
	ALTRERANTIVE	ROUTE	
	FROM P29 INTO RETURN.	HARRY MILLER ROAD, SUBWAY ROAD, ALB	ERT STREET, PHILLIP STREET ALONG ALEXANDRA STREET INTO THE TAXI RANK AND
	SETTING DOWN	AND PICKING UP PASSENGERS:	
	STREET INTO 1 2.NARROWTEX I	NTO LOSKOP ROAD. O BROOMCLIFFE ROAD. O BANK ROAD.	ALEXANDRA
12.18	FROM APPROVE WAY. UP TO WE	0050215 - ESTCOURT TO ZWELISHA: D TAXI RANK IN ZWELITSHA LOCATION ANI MBEZI, PROCEED ALONG P29, INTO MARTII IXI RANK AND RETURN ALONG THE FORWA	TURN LEFT INTO P29 NTABAMHLOPHE ROAD LOADING AND OFFLOADING ALONG THE ROAD, HELLET ROAD, RICHMOND ROAD, CONNOR STREET ,TURN INTO ALEXANDRA RD ROUTE IN REVERSE.
12.19	FROM APPROVE STREET, LEFT IN ROAD, PROCEEI REVERSE ROUT ALTERNATIVE B FROM KHWEZI U STRAIGHT TILL I	ITO ALBERT STREET DROP/PICK ALONG LE D STRAIGHT THEN RIGHT UNNAMED ROAD ES TO ESTCOURT TAXI RANK. ACKWARD ROUTE: INNMAED ROADS WITH PASSENGERS INTO	ERS TURN RIGHT INTO ALEXANDRA STREET CROSSING ROBOTS TURN RIGHT PATERSON FT LORNE STREET CROSSING THE BRIDGE DROP/PICK PROCEED, TURN LEFT KEMPS O KHWEZI DROPPING OFF PASSENGERS AND PICKING UP PASSENGERS ALONG ROAD IN LEFT KEMPS ROAD, TURN RIGHT R103 CROSSING THE BRIDGE BECOMES LORNE STREET IHT PHILIP STREET THEN RIGHT INTO APPROVED TAXI RANK IN ESTCOURT

		<b>transport</b> Department: Transport Province of KwaZulu-Natal		GAZETTE LGKZNG47-2023-FEB REGION: ALL
1)	Application Nur	nber: APP0151045	2)	Gazette Number: LGKZNG47-2023-FEB
3)	Applicant: AS K ID NO. 70092856 Association: BE		4)	Applicant Address: P.O BOX 397 BERGVILLE 3350
5)	Existing Licence ID NO. NOT APP	e Holder: NOT APPLICABLE PLICABLE	6)	Existing Licence Holder Address: NOT APPLICABLE
7)	Type of applicat	ion: NEW OPERATING LICENCE	8)	Operating Licence Number: NOTAVAILABLE
9)	Vehicle Type: M	INIBUS	10)	1 X 15 (SEATED) + 0 (STANDING)
11)	Region: UTHUK	ELA		
12.1	FROM ZWELISH JOIN P288, TURI			SERVE B AND RETURN, JOIN D1378, TURN RIGHT TO D1379 AND AM, TURN LEFT TO WEST STREET, LEFT TO BERGVILLE TAXI RANK,

		<b>transport</b> Department: Transport Province of KwaZulu-Natal		GAZETTE LGKZNG47-2023-FEB REGION: ALL
1)	Application Nun	nber: APP0151047	2)	Gazette Number: LGKZNG47-2023-FEB
3)	Applicant: S MA ID NO. 87082060 Association: TU		4)	Applicant Address: P.O BOX 93 TUGELA FERRY 3010
5)	Existing Licence ID NO. 88120658	e Holder: SSC SITHOLE 323080	6)	Existing Licence Holder Address: P.O BOX 1095 TUGELA FERRY 3010
7)	Type of applicat	tion: NORMAL TRANSFER	8)	Operating Licence Number: LGKZN0203000850
9)	Vehicle Type: M	INIBUS	10)	1 X 14 (SEATED) + 0 (STANDING)
11)	Region: UMZINY	ATHI		
12.1	FROM APPROVE	)052777 - TUGELA FERRY TO PIETERMARITZBUR( ED TAXI RANK IN TUGELA FERRY INTO R33 PASS 3URG TAXI RANK, RETURN ALONG FORWARD RO	GREYTOWN, PASS	NEW HANOVER INTO OLD GREYTOWN ROAD INTO
12.2	2202DH2202C710052780 - TUGELA FERRY TO GREYTOWN FROM APPROVED TAXI RANK IN TUGELA FERRY INTO R33 ROADS, PASS KEATES DRIFT - INTO GREYTOWN TAXI RANK RETURN ALONG THE SAME ROUTE.			
12.3	2202DH2202DH00052781 - TUGELA FERRY TO POMEROY FROM APPROVED TAXI RANK IN TUGELA FERRY INTO R33 AND PROCEED TO POMEROY TAXI RANK, RETURN ALONG THE SAME ROUTE.			
12.4	FROM APPROVE			NEW HANOVER INTO OLD GREYTOWN ROAD INTO N3 DROP OFF IND LOAD PASSENGERS, RETURN ALONG THE FORWARD ROUTE

		<b>transport</b> Department: Transport Province of KwaZulu-Natal		GAZETTE LGKZNG47-2023-FEB REGION: ALL
1)	Application Num	<b>iber:</b> APP0151051	2)	Gazette Number: LGKZNG47-2023-FEB
3)	Applicant: BC M ID NO. 53072953 Association: MC	OLOI 150080 NNDLO & DISTRICT TAXI OWNERS ASSOCIATION	4)	Applicant Address: P.O BOX 582 EMONDLO 3105
5)	Existing Licence ID NO. NOT APP	• Holder: NOT APPLICABLE LICABLE	6)	Existing Licence Holder Address: NOT APPLICABLE
7)		ion: NEW OPERATING LICENCE	8)	Operating Licence Number: LGKZN0803001116
9)	Vehicle Type: M		10)	1 X 15 (SEATED) + 0 (STANDING)
11)	Region: ZULULA	ND		
12.1	220710220710000	52189 - CHARTER SERVICE		
		TAXI RANK TO POINT WITHIN THE PROVINCE OF KZN ONLY	7. NO PIC	KING UP OR SETTING DOWN OF PASSENGERS EN ROUTE.
12.2	FROM MONDLO GRACE, RIGHT T	052178 - MONDLO TO DUNDEE TAXI RANK, LEFT TO 3RD AVENUE TO GOBINSIMBI, PICKIN TURN TO P54 TO BLOOD RIVER, TURN LEFT TO R33 TO KING E ROUTE WITH PASSENGERS.	G UP PAS GSLEY, T	SSENGERS, JOINING P411 ROAD, PASS POLICE STATION TO AYSIDE, PROCEED WITH R33 / R68 TO DUNDEE TAXI RANK AND
12.3	2207101205GJ100	052176 - MONDLO TO JOHANNESBURG		
	STARTING POINT: MONDLO TAXI RANK, TURN LEFT TO 3RD AVENUE, RIGHT TO GOBINSIMBI STREET, PASS MONDLO POLICE STATION, PROCEED TO P411 ROAD TO GRACE, TURN RIGHT TO P54 TO BLOOD RIVER, R34, PASS UTRECHT, TURN RIGHT TO N11, PROCEED TO MAJUBA PASS, ALONG THE SAME NATIONAL ROAD TO CHARLESTOWN, VOLKSRUST, RIGHT TO R23 TO PEREKOP, PASS PLATRAND TO STANDERTON, STOP FOR REFRESHMENTS, START TO R23 GREVLING STAD TO BALFOUR TO HEIDELBERG, LEFT TO N3 TO VOSLOORUS TAXI RANK, BACK TO N3, PASS ALBERTON TO R23 TO GERMISTON TAXI RANK, BACK TO N3, LEFT TO COMMISSIONER STREET, JEPPE STREET, RISSIK STREET, TO ELOFF TO DEVILLIERS STREET TO PARK TAXI RANK, PARK TAXI RANK TO BARA CITY SOWETO, FROM BLOEMFONTEIN ROAD, PORT SHEPSTONE ROAD, BACK TTO N2, OFF TO N11 TO PARK TAXI, PANK, PICK UP AND BACK THE SAME ROUTES.			, TURN RIGHT TO N11, PROCEED TO MAJUBA PASS, ALONG THE PP, PASS PLATRAND TO STANDERTON, STOP FOR EFT TO N3 TO VOSLOORUS TAXI RANK, BACK TO N3, PASS ER STREET, JEPPE STREET, RISSIK STREET, TO ELOFF TO
12.4	2207102206LS100	052177 - MONDLO TO DURBAN		
	GLUCKSTADT TO ULTRA CITY STO ARGYLE, LEFT T MAIN ROAD TO H	OP FOR REFRESHMENTS, START BACK TO N2, PASS STANG O UMNGENI ROAD, OFFLOAD PASSENGERS AT DURBAN S HILL STREET PINETOWN TAXI RANK, AND BACK TO EMOND	ESHOW GER, LEF TATION,	E, TO GINGINDLOVU, RIGHT TO DOKODWENI TO N2, MANDINI TO T TO BALLITO, RIGHT TO M4, PASS UMHLANGA ROCKS, RIGHT TO PROCEED AND TURN RIGHT TO BEREA ROAD TO N3, RIGHT OLD
12.5	2207102207J5000	52179 - MONDLO TO VRYHEID		
	TURN RIGHT TO PASSENGERS TO EMNET STREET, SECOND ROUTE BOREN, MARKE	CRESCENT STREET, PASS MPOFINI SECONDARY SCHOOL O MASONS STREET, EAST STREET, HIGH STREET, PRESID PARK STREET, EDWARD STREET, BACK TO CHURCH STRI ENTERING VRYHEID, FROM R34, PASS LAKE SIDE, PROCE	., PASS V ENT STR EET AND EDED TO BACK TO	D P463, PICK UP PASSENGERS ON ALL WARDS, TURN LEFT TO R34, RYHEID STATION, PROCEED TO CHURCH STREET, DELIVERING EET, LANDROS STREET, DEPUTASIE STREET, WEST STREET, CROSS UTRECHT STREET, TURN RIGHT TO SHOPRITE TAXI RANK, D EAST CROSS SOUTH STREET, UITLANDER, HEREN, AFRIKANER, EAST STREET, TURN RIGHT TO HLOBANE STREET, SMALL NK, BACK TO MONDLO ALONG THE SAME ROUTE.
12.6	2207102202BQ10	052180 - MONDLO TO NEWCASTLE		
	RIVER STORE, C RIGHT TO NEWC	ROSS R33 TO R34, TURN LEFT TO R37, PASS NINE MILE, LI ASTLE TAXI RANK AND RETURN WITH PASSENGERS THE S	EFT TO N	POLICE STATION, PROCEED TO P411, RIGHT TO P54, PASS BLOOD 11, TURN TO ALLEN STREET AT THE LAST ROBOT, TURN LEFT AND UTE.
12.7	2207102207J5000	52183 - MVUZINI TO VRYHEID		
	AVENUE TO P46 SCHOOL, PASS TAXI RANK THE	3, PICKING UP PASSENGERS ON ALL MONDLO WARDS, LEF VRYHEID STATION, PROCEED TO CHURCH STREET, RIGHT SAME ROUTES.	FT TO R3	NI, PASS KWA MCHINSWAQNE CEMETRY, PROCEED TO 3RD 4, RIGHT TO CRESCENT STREET, PASS MPOFINI SECONDARY DROS STREET, RIGHT TO SHOPRITE TAXI RANK, BACK TO MVUZINI
12.8	2207102207GY10	052181 - MONDLO TO NQUTU		
		T: MONDLO TAXI RANK, LEFT TO 3RD AVENUE TO GOBINSII TURN LEFT TO P54, PROCEED TO NQUTU, TURN LEFT TO T		CEED TO P258, PASS KWAMANYATHI BOTTLE STORE, PASS K, RETURN BACK WITH PASSENGERS THE SAME ROUTE.

		<b>transport</b> Department: Transport Province of KwaZulu-Natal		GAZETTE LGKZNG47-2023-FEB REGION: ALL
1)	Application Nun	nber: APP0151053	2)	Gazette Number: LGKZNG47-2023-FEB
3)	Applicant: NS M ID NO. 53120207 Association: TU		4)	Applicant Address: P.O BOX 139 TUGELA FERRY KWAZULU-NATAL 3010
5)	Existing Licence ID NO. NOT APF	e Holder: NOT APPLICABLE PLICABLE	6)	Existing Licence Holder Address: NOT APPLICABLE
7)	Type of applicat	tion: NEW OPERATING LICENCE	8)	Operating Licence Number: NOTAVAILABLE
9)	Vehicle Type: M		10)	1 X 15 (SEATED) + 0 (STANDING)
11)	Region: UMZIN	YATHI		
12.1	MBANGWENI, O WITH RETIEF, T	PHATE, OPHATE, THEN TURN LEFT WITH P73 TO R	74, THEN TURN RI	A-KOPI, THEN KWAKOPI TURN RIGHT WITH P128 PASS GHT WITH R74 STRAIGHT TO RETIEF STREET, THEN TURN LEFT IREET TO WEENEN TAXI RANK DROP OFF AND RETURN BACK
12.2	STATION, CARR		ROBOTS, TURN L	R33 PASS CWAKA, PASS POMEROY, PASS HELPMEKAAR POLICE EFT INTO WILSON STREET, TURN WITH VICTORIA STREET, THEN TH PASSENGERS USING THE SAME ROUTE.
12.3				R33, TURN RIGHT INTO P1272 PASS SIVIVANENI PICK AND DROP, II DROP OFF AND PICK UP AND RETURN USING THE SAME ROUTE
12.4				OSPITAL, PASS NGIDI PICK UP AND DROP OFF PASS CWAKA THEN ENI AND RETURN WITH THE PASSENGERS USING THE SAME
12.5	FROM APPROVE	0052777 - TUGELA FERRY TO PIETERMARITZBURG ED TAXI RANK IN TUGELA FERRY INTO R33 PASS G BURG TAXI RANK, RETURN ALONG FORWARD ROU		NEW HANOVER INTO OLD GREYTOWN ROAD INTO
12.6	FROM APPROVE			STLE PASS VOLKSRUST, STANDERTON PASS BALFOUR INTO ND RETURN ALONG THE FORWARD ROUTE IN RESERVE.
12.7		0052780 - TUGELA FERRY TO GREYTOWN ED TAXI RANK IN TUGELA FERRY INTO R33 ROADS	, PASS KEATES DI	RIFT - INTO GREYTOWN TAXI RANK RETURN ALONG THE SAME
12.8		0052781 - TUGELA FERRY TO POMEROY ED TAXI RANK IN TUGELA FERRY INTO R33 AND PF	OCEED TO POME	ROY TAXI RANK, RETURN ALONG THE SAME ROUTE.
12.9	FROM APPROVE			NEW HANOVER INTO OLD GREYTOWN ROAD INTO N3 DROP OFF ND LOAD PASSENGERS, RETURN ALONG THE FORWARD ROUTE

		<b>transport</b> Department: Transport Province of KwaZulu-Natal		GAZETTE LGKZNG47-2023-FEB REGION: ALL
1)	Application Nun	nber: APP0151054	2)	Gazette Number: LGKZNG47-2023-FEB
3)	Applicant: S MN ID NO. 95041757 Association: TU		4)	Applicant Address: ESIDAKENI AREA TUGELA FERRY 3010
5)	Existing Licence ID NO. NOT APP	e Holder: NOT APPLICABLE PLICABLE	6)	Existing Licence Holder Address: NOT APPLICABLE
7)	Type of applicat	ion: NEW OPERATING LICENCE	8)	Operating Licence Number: NOTAVAILABLE
9)	Vehicle Type: M	INIBUS	10)	1 X 14 (SEATED) + 0 (STANDING)
11)	Region: UMZIN	ATHI		
12.1	MBANGWENI, O WITH RETIEF, T	PHATE, OPHATE, THEN TURN LEFT WITH P73 TO F	R74, THEN TURN RI	A-KOPI, THEN KWAKOPI TURN RIGHT WITH P128 PASS GHT WITH R74 STRAIGHT TO RETIEF STREET, THEN TURN LEFT IREET TO WEENEN TAXI RANK DROP OFF AND RETURN BACK
12.2	STATION, CARR		ROBOTS, TURN L	R33 PASS CWAKA, PASS POMEROY, PASS HELPMEKAAR POLICE EFT INTO WILSON STREET, TURN WITH VICTORIA STREET, THEN TH PASSENGERS USING THE SAME ROUTE.
12.3				R33, TURN RIGHT INTO P1272 PASS SIVIVANENI PICK AND DROP, II DROP OFF AND PICK UP AND RETURN USING THE SAME ROUTE
12.4				OSPITAL, PASS NGIDI PICK UP AND DROP OFF PASS CWAKA THEN ENI AND RETURN WITH THE PASSENGERS USING THE SAME
12.5	FROM APPROVE	0052777 - TUGELA FERRY TO PIETERMARITZBURG ED TAXI RANK IN TUGELA FERRY INTO R33 PASS ( BURG TAXI RANK, RETURN ALONG FORWARD ROL	GREYTOWN, PASS	NEW HANOVER INTO OLD GREYTOWN ROAD INTO
12.6	FROM APPROVE			STLE PASS VOLKSRUST, STANDERTON PASS BALFOUR INTO ND RETURN ALONG THE FORWARD ROUTE IN RESERVE.
12.7		0052780 - TUGELA FERRY TO GREYTOWN ED TAXI RANK IN TUGELA FERRY INTO R33 ROADS	S, PASS KEATES DI	RIFT - INTO GREYTOWN TAXI RANK RETURN ALONG THE SAME
12.8		0052781 - TUGELA FERRY TO POMEROY ED TAXI RANK IN TUGELA FERRY INTO R33 AND PI	ROCEED TO POME	ROY TAXI RANK, RETURN ALONG THE SAME ROUTE.
12.9	FROM APPROVE			NEW HANOVER INTO OLD GREYTOWN ROAD INTO N3 DROP OFF ND LOAD PASSENGERS, RETURN ALONG THE FORWARD ROUTE

		transport Department: Transport Province of KwaZulu-Natal		GAZETTE LGKZNG47-2023-FEB REGION: ALL
	SAM			
1) 3)	Applicant: S MN ID NO. 95041757		2) 4)	Gazette Number: LGKZNG47-2023-FEB Applicant Address: ESIDAKENI AREA TUGELA FERRY 3010
5)	Existing Licence ID NO. NOT APF	e Holder: NOT APPLICABLE PLICABLE	6)	Existing Licence Holder Address: NOT APPLICABLE
7)	Type of applicat	tion: NEW OPERATING LICENCE	8)	Operating Licence Number: NOTAVAILABLE
9)	Vehicle Type: M	IINIBUS	10)	1 X 15 (SEATED) + 0 (STANDING)
11)	Region: UMZIN)	YATHI		
12.1	MBANGWENI, O WITH RETIEF, T	PHATE, OPHATE, THEN TURN LEFT WITH P73 TO R74	4, THEN TURN RI	A-KOPI, THEN KWAKOPI TURN RIGHT WITH P128 PASS GHT WITH R74 STRAIGHT TO RETIEF STREET, THEN TURN LEFT TREET TO WEENEN TAXI RANK DROP OFF AND RETURN BACK
12.2	STATION, CARR		OBOTS, TURN L	R33 PASS CWAKA, PASS POMEROY, PASS HELPMEKAAR POLICE EFT INTO WILSON STREET, TURN WITH VICTORIA STREET, THEN TH PASSENGERS USING THE SAME ROUTE.
12.3				R33, TURN RIGHT INTO P1272 PASS SIVIVANENI PICK AND DROP, II DROP OFF AND PICK UP AND RETURN USING THE SAME ROUTE
12.4				OSPITAL, PASS NGIDI PICK UP AND DROP OFF PASS CWAKA THEN ENI AND RETURN WITH THE PASSENGERS USING THE SAME
12.5	FROM APPROVE	0052777 - TUGELA FERRY TO PIETERMARITZBURG ED TAXI RANK IN TUGELA FERRY INTO R33 PASS GR 3URG TAXI RANK, RETURN ALONG FORWARD ROUTI		NEW HANOVER INTO OLD GREYTOWN ROAD INTO
12.6	FROM APPROVE			STLE PASS VOLKSRUST, STANDERTON PASS BALFOUR INTO
12.7		0052780 - TUGELA FERRY TO GREYTOWN ED TAXI RANK IN TUGELA FERRY INTO R33 ROADS, F	PASS KEATES DI	RIFT - INTO GREYTOWN TAXI RANK RETURN ALONG THE SAME
12.8		0052781 - TUGELA FERRY TO POMEROY ED TAXI RANK IN TUGELA FERRY INTO R33 AND PRC	CEED TO POME	ROY TAXI RANK, RETURN ALONG THE SAME ROUTE.
12.9	FROM APPROVE			NEW HANOVER INTO OLD GREYTOWN ROAD INTO N3 DROP OFF IND LOAD PASSENGERS, RETURN ALONG THE FORWARD ROUTE

		<b>transport</b> Department: Transport <b>Province of KwaZulu-Natal</b>		GAZETTE LGKZNG47-2023-FEB REGION: ALL
1)	Application Num	ber: APP0151060	2)	Gazette Number: LGKZNG47-2023-FEB
3)	Applicant: AD MA ID NO. 54040610 Association: KLII		4)	Applicant Address: P.O BOX 2366 LADYSMITH
5)	Existing Licence ID NO. NOT APPI	Holder: NOT APPLICABLE ICABLE	6)	3370 Existing Licence Holder Address: NOT APPLICABLE
7)	Type of applicati	on: NEW OPERATING LICENCE	8)	Operating Licence Number: LGKZN0303000007
9)	Vehicle Type: MI	NIBUS	10)	1 X 15 (SEATED) + 0 (STANDING)
11)	Region: UTHUKE	LA		
12.1		35094 - CHARTER SERVICE FROM KLIPRIVER TAXI F DF PASSENGERS EN ROUTE.	RANK TO POINT	S WITHIN THE PROVINCE OF KZN ONLY. NO PICKING UP OR
12.2	22222DG2100BF00051104 - DRIEFONTEIN TO LADYSMITH FROM APPROVED TAXI RANK IN MATHONDWANE TAXI RANK TO STATION POINT IN NGOGO THROUGH DRIEFONTEIN ROAD D837, FROM NGOGO ALONG DRIEFONTEIN ROAD, D837, TURN OFF RANJIESVLAKTE, LOAD AND OFF LOAD, ALONG DRIEFONTEIN ROAD D837 GUDLINTABN TURN OFF LOAD AND OFF LOAD ALONG DRIEFONTEIN ROAD D837, TURN OFF RANJIESVLAKTE, LOAD AND OFF LOAD, ALONG DRIEFONTEIN ROAD D837, TURN OFF RANJIESVLAKTE, LOAD AND OFF LOAD, ALONG DRIEFONTEIN ROAD D837, TURN OFF ROAD, TURN LEFT INTO WATERSHED AND BALDASKRAAL, LOAD AND OFF LOAD AND BACK TO DRIEFONTEIN ROAD D837, ALONG DRIEFONTEIN ROAD D837, INTO DOORNHOEK, TURN OFF LOAD AND OFF LOAD AND D6F LOAD, ALONG DRIEFONTEIN ROAD, ALONG DRIEFONTEIN ROAD, D837, TURN INTO NEWCASTLE ROAD N11, TURN OFF, INTO THOMPSON ROAD, ALONG THOMPSON ROAD INTO ILLING ROAD, OFF LOAD, AND TURN NITO NEWCASTLE ROAD N11, TURN LEFT INTO THOMPSON ROAD, ALONG THOMPSON ROAD INTO ALFRED STREET, TURN LEFT INTO CRAWSHAW ROAD INTO LYELL STREET AND TURN LEFT INTO ILLING ROAD, OFF LOAD, AND TURN ALFRED STREET, TURN LEFT INTO CRAWSHAW ROAD INTO LYELL STREET, TURN LEFT INTO LYELL STREET, TURN LEFT INTO LYELL STREET, TURN LEFT INTO LYELL STREET, TURN LEFT INTO LYELL STREET, TURN LEFT INTO LYELL STREET, TURN LEFT INTO LYELL STREET, TURN LEFT INTO LYELL STREET, TURN RIGHT INTO LYELL STREET, TURN RIGHT INTO LYELL STREET, TURN RIGHT INTO LYELL STREET, TURN RIGHT INTO LYELL STREET, TURN RIGHT INTO LYELL STREET, TURN RIGHT INTO LYELL STREET, TURN RIGHT INTO LYELL STREET, TURN RIGHT INTO LYELL STREET, TURN RIGHT INTO LYELL STREET TAXI RANK, AND BACK TO ILLING ROAD FROM ILLING ROAD TAXI RANK TURN LEFT INTO ILLING ROAD, TURN RIGHT INTO ILLING ROAD INTO THOMPSON ROAD, TURN RIGHT INTO NEWCASTLE ROAD, ALTERNATIVELY FROM ILLING ROAD, TURN RIGHT INTO ALFRED STREET ALONG ALFRED STREET TURN RIGHT INTO NEWCASTLE ROAD, ALTERNATIVELY FROM ILLING ROAD, TURN RIGHT INTO ILLING ROAD DINTO THOMPSON ROAD, TURN RIGHT INTO NEWCASTLE ROAD N11, TURN OFF LOAD AND OFFLOAD, ALONG DRIEFONTEIN ROAD INTO			

	transport         Department:         Transport         Province of KwaZulu-Natal		GAZETTE LGKZNG47-2023-FEB REGION: ALL
1)	Application Number: APP0151061	2)	Gazette Number: LGKZNG47-2023-FEB
3)	Applicant: BP MCHUNU ID NO. 6001017628084 Association: BERGVILLE TAXI ASSOCIATION	4)	Applicant Address: P O BOX 397 BERGVILLE KWAZULU-NATAL
5)	Existing Licence Holder: NOT APPLICABLE ID NO. NOT APPLICABLE	6)	3350 Existing Licence Holder Address: NOT APPLICABLE
7)	Type of application: NEW OPERATING LICENCE	8)	Operating Licence Number: NOTAVAILABLE
9)	Vehicle Type: MINIBUS	10)	1 X 15 (SEATED) + 0 (STANDING)
11)	Region: UTHUKELA		
12.1	2202DH2202DH00047598 - MAZIZINI- BERGVILLE FROM MAZIZINI TAXI RANK STRAIGHT WITH P304, TURN RIGHT INTO SCHOOL, ON THE SAME ROUTE, TURN RIGHT TO P340, TURN LEFT TO BERGVILLE TAXI RANK, DIRECT AND RETURN WITH THE SAME R	TO KINĠSWAY, 1	

		transport		GAZETTE	
2		Department:			
		Transport			
	ALLANDER SAULE	Province of KwaZulu-Natal		REGION: ALL	
1)	Application Nun	nber: APP0151062	2)	Gazette Number: LGKZNG47-2023-FEB	
<b>,</b>	Applicant: S MB ID NO. 81060257 Association: BA		4)	Applicant Address: P.O BOX 59391 MUNSTER 4278	
	Existing Licence ID NO. 76090905	Holder: ZM MBHELE 113087	6)	Existing Licence Holder Address: P.O BOX 59275 MUNSTER	
7)	Type of applicat	ion: NORMAL TRANSFER	8)	4278 Operating Licence Number: LGKZN1003000384	
1	Vehicle Type: M	INIBUS	10)	1 X 15 (SEATED) + 0 (STANDING)	
11)	Region: UGU-O	GWINI			
12.1	2206FG220BGG0	00194259 - PORT EDWARD TO WOZA / NZIMAKWE ROUTE.			
	TURN LEFT TOW	ARDS IZINGOLWENI. NZIMAKWE ROADTARR ROAD, PF	ROCEED TO	R61 TOLL TOWARDS MARGATE , PROCEED R61 PALM BEACH, D MUNSTER ROAD ?MUNSTER SHOPPING CENTRE, TURN RIGHT AT GATE STORE, THONGASI ROAD D1097, TURN RIGHT D0861- WARD TAXI RANK.	
12.2	2206FG220BGG0	00194260 - PORT EDWARD - XOLO/ GCILIMA ROUTE			
	ROAD, TURN RIG ROAD, PROCEE DROP OFF AND	GHT PENDUKA TOWARDS GCILIMA AND MARGATE TAXI RA D PASS JABULANI STORE D1095 GRAVEL XOLO SERVICE (	ANK, PROG GRAVEL R JND AT NK	S XOLO ROUTE TRIBAL AREA, PORT EDWARD/ IZINGOLWENI TARR SEED WITH GRAVEL ROAD PENDUKA MANZAMHLOPHE GRAVEL OAD, PROCEED ALONG TOWARDS GCILIMA, KWA MKHIZE STORE ? OTHANENI/THUTHUKA TAXI RANK, TURN RIGHT OKHUSHWINI SAME BACK.	
12.3	2206FG22067A0	0194261 - PORT EDWARD TO PORT SHEPSTONE			
	FROM PORT EDWARD TAXI RANK TURN RIGHT TO THE ROBOT, AT THE ROBOT TURN LEFT TO R61 AND PROCEED WITH R61 TOWARDS MUNSTER PICK UP AND DROP OFF AT MUNSTER, PROCEED TO TRAFALGAR PICK UP AND DROP OFF AND PROCEED TOWARDS SAN LAMEER PICK UP AND DROP OFF MARINA BEACH PROCEED TOWARDS SOUTHBROOM BUS STOP PICK UP AND DROP. PROCEED STRAIGHT WITH R61, TURN LEFT TO ALFORD ROAD AND TURN RIGHT WITH ALFORD TO R620, PROCEED WITH R620 MARINE DRIVE TO MANABA PICK UP AND DROP OFF AT MANABA BUS STOP, PROCEED WITH MARINE DRIVE UVONGO PICK UP AND DROP OFF UVONGO BUS STOP, PROCEED TO ST MICHAELS PICK UP AND DROP OFF AT ST MICHAELS, PROCEED TO SHELLY BEACH STOP AT ABRI SPIES PICK UP AND DROP OFF, PROCEED WITH MARINE DRIVE TOWARDS MC DONALDS FARM STOP AND DROP OFF PORT SHEPSTONE TECHNIKON PROCEED WITH R61TURN RIGHT AT QUARRY ROAD INTERSECTION TURN LEFT IN BAZLEY ROAD TURN LEFT INTO CORNNER ROAD TURN RIGHT IN MC ARTHUR STREET TURN RIGHT IN DENNIS SHEPSTONE TURN LEFT IN RYDER STREET ACROSS NELSON MANDELA INTO PORT SHEPSTONE TAXI RANK SAME ROUTE BACK TO PORT EDWARD. (CHANGE OF STARTING POINT) AS PER THE DECISION OF THE BOARD.				
12.4	2206EV2206EZ0	0194264 - MVUTSHINI TO MARGATE.			
	D1091 AT BANG RIGHT INTO FAS	UNI STORE PICK UP BANGUNI STORE, PROCEED THEN TU	JRN LEFT I AMSGATE	NKUNTSHANE PICK UP AT MBHELE BUS STOP, TURN RIGHT TO NTO GRAVEL ROAD OATLANDS TOWARDS GAMALAKHE, TURN TURN LEFT WITH R620 TO MARGATE-PROCEED WITH MARINE	
12.5	2206EO2206EZ0	0194265 - 8.GCILIMA ROUTE TO MARGATE.			
	STOPPING ZONI PROCEED ALON INTO EMOYENI	E TURN RIGHT D203 BHOKÓDISA, STOP AT MHLABULUNGI IG D203, TURN LEFT AT R61 TOWARDS MARGATE, TURN L FAXI RANK, AND RETURN OPPOSITE ROUTE BACK.	LE SCHOO	INI MBAMBI HIGH SCHOOL PICK UP AND DROP OFF, MQADI DL, THANDOKUHLE / SHAKA STORE DROP OFF AND PICK UP, IMSGATE TURN OFF, TURN LEFT IN MARINE DRIVE, TURN RIGHT	
12.6		0194266LAMONT ROUTE- MARGATE .			
	STOP PICK UP A LAMONT BIG ST	ND DROP OFF, MTHOMBOTHI SCHOOL STOPPING ZONE,	PROCEED	IIGH SCHOOL, PROCEED ALONG D1091 GRAVEL ROAD, DLAMINI ALONG TO LUDIMALA CLINIC PICK UP AND DROP OFF ZONE, OAD NGWEMABALA, TURN TOWARDS SUNDUZA TAXI RANK. USE	
12.7	220BGG2206EZ0	0194262 - PORT EDWARD TO MARGATE.			
	FROM PORT EDWARD TAXI RANK TURN RIGHT TO THE ROBOT, AT THE ROBOT TURN LEFT TO R61 AND PROCEED WITH R61 TOWARDS MUNSTER PICK UP AND DROP OFF AT MUNSTER, PROCEED TO TRAFALGAR PICK UP AND DROP OFF AND PROCEED TOWARDS SAN LAMEER PICK UP AND DROP OFF MARINA BEACH PROCEED TOWARDS SOUTHBROOM BUS STOP PICK UP AND DROP OFF, PROCEED STRAIGHT WITH R61, TURN LEFT TO ALFORD ROAD AND TURN RIGHT WITH ALFORD TO R620, PROCEED WITH R620 TO EMOYENI TAXI RANK, SAME ROUTE BACK TO THE RANK.				
12.8	2206EO2206EZ0	0194263 - GCILIMA TO MARGATE GCILIMA TAXI RANK.			
	FROM GCILIMA R-D MARGATE, SERVICE TURN LEFT NKAMPINI-MBAMBI HIGH SCHOOL PICK UP DROP OFF MQADI STOPPING ZONE, TURN RIGHT D203- BHOKODISA, STOP AT MHLABULUNGILE SCHOOL, THANDOKUHLE STORE/SHAKA STORE DROP OFF AND PICK UP, PROCEED ALONG D203, TURN LEFT R61 TOWARDS MARGATE, TURN LEFT AT RAMSGATE TURN OFF, TURN RIGHT AT ALFORD AVENUE, TURN LEFT IN MARINE DRIVE, TURN INTO EMOYENI TAXI RANK, RETURN SAME BACK TO GCILIMA.				
12.9	220BGG2206FG0	00194258 - PORT EDWARD / BRAEMAR/IZINGOLWENI/ MAR	GATE ROL	ITE	
	IZINGOLWENI, T ROAD – ENKONI PROCEED TO BI	URN RIGHT- GRAVEL ROAD BREAMER /NZIMAKWE ROAD, ENI TOWARDS NZIMAKWE, PROCEED ALONG, PASS ENTA	ENKONEN BENI SCH EDWARD,	O BREAMER ROAD. PROCEED ALONG BREAMER ROAD TOWARDS II STORE- DROP OFF AND PICK UP, PROCEED ALONG GRAVEL OOL, PROCEED SOMPISI STORE, TURN LEFT D861 TO WOZA, PROCEED PASS THONGASI SCHOOL, THONGASI TAXI RANK, BACK.	

		<b>transport</b> Department: Transport Province of KwaZulu-Natal		GAZETTE LGKZNG47-2023-FEB REGION: ALL	
1)	Application Nun	nber: APP0151070	2)	Gazette Number: LGKZNG47-2023-FEB	
3)	Applicant: LN D ID NO. 72011555 Association: QC		4)	Applicant Address: P.O BOX 35992 UMZINTO 4200	
5)	Existing Licence ID NO. NOT APP	e Holder: NOT APPLICABLE PLICABLE	6)	Existing Licence Holder Address: NOT APPLICABLE	
7)	Type of applicat	tion: NEW OPERATING LICENCE	8)	Operating Licence Number: NOTAVAILABLE	
9)	Vehicle Type: M	INIBUS	10)	1 X 15 (SEATED) + 0 (STANDING)	
-, 11)	Region: UGU-O		,		
, 12.1	22066V2206LS10	0056319 - UMZINTO TO QOLOQOLO			
	FROM APPROVE	ED TAXI BANK LOAD AND PROCEED WITH P19	7 AND PROCEED WITH	H P75 TO QOLOQOLO LOCATION.	
12.2		0056323 - PORT SHEPSTONE TO QOLOQOLO			
			2 PROCEED SPOFU B	OAD TO LELLAS DRIFT 5 TO QOLOQOLO LOCATION.	
12.3		0056333 - NOMOYI TO UMZINTO			
				PROCEED WITH D955 TO HELLOS TO UMZINTO TAXI RANK.	
12.4		D056318 - EMADUNGENI TO DURBAN.	20 TO LELLOS DRIFT 5	THOSELD WITT DOGS TO TILLEOS TO DIVIZINTO TAXI DAIN.	
-	FROM EMADUNGENI PICK UP PROCEED WITH UMGAI ROAD PICK UP PROCEED WITH ROAD P75 PICK UP PROCEED WITH ROAD P197 VIA UMZINTO TAXI RANK DROP OFF ONLY PROCEED WITH P22 PROCEED WITH P23 ROAD VIA SCOTBURGH DROP OFF ONLY PROCEED WITH N2 FREEWAY VIA ISIPINGO THROUGH JOYNER ROAD PROCEED WITH M35 DROP OFF ONLY PROCEED WITH M35 DROP OFF ONLY PROCEED WITH PROSPECTON ROA BACK TO N2 FREEWAY PROCEED WITH M4 FREEWAY TO WARWICK AVENUE IN DUBBAN RANK DROP OFF AND LOAD BACK TO EMADUNGENI.				
12.5	2206LS2206LS00	0056320 - DURBAN TO QOLOQOLO.			
	FROM APPROVE	E TAXI RANK LOAD AND PROCEED WITH M4 P	ROCEED WITH N2 SOL	JTH AND PROCEED WITH P197 TO P75 AND QOLOQOLO GET TO	
12.6	2206LS2206LS00	0056322 - TURTON TO QOLOQOLO.			
			U ROAD PROCEED WIT	TH LELLOS DRIFT 5 TO QOLOQOLO LOCATION.	
12.7	FROM APPROVE	0056324 - DURBAN TO NOMOYI ED TAXI RANK LOAD AN PROCEED N2 SOUTH I LELLOS DRIFT 5 TO D955 TO NOMOYI LOCAT		M4 PROCEED N2 SOUTH AND PROCEED WITH P197 TO P75 AND	
12.8		0056325 - DURBAN TO EMADUNGENI			
		ED TAXI RANK LOAD AND PROCEED WITH M4	PROCEED WITH N2 SC	DUTH PROCEED WITH P197 TO P75 PROCEED WITH UMGAI ROAD	
12.9	2206LS2206LS00	0056328 - DADENI TO DURBAN			
		ED TAXI RANK LOAD AND PROCEED WITH D95 RWICK AVENUE.	55 PROCEED LELLOS D	DRIFT TO P75 PROCEED WITH N2 NORTH PROCEED WITH M4	
12.10	2206LS2206LS00	0056329 - HYMAN TO TURTON			
	FROM APPROVE	ED TAXI LOAD PROCEED WITH LELLOS DRIFT	5 PROCEEWD WITH S	POFU ROAD TO TURTON LOCATION.	
12.11	2206LS2206LS00	0056330 - LELLOS DRIFT TO TURTON			
	FROM APPROVE	ED TAXI RANK LOAD PROCEED WITH LELLOS	DRIFT 5 TO SPOFU RC	AD PROCEED TO TURTON LOCATION.	
12.12	2206LS2206LS00	0056331 - LELLOS DRIFT TO DURBAN			
			RIFT 5 PROCEED WITH	1 D955 BHOBHWENI LOATION PROCEED TO R102 PROCEED WITH	
10.10					
12.13		0056332 - EMADUNGENI TO UMGOHA			
10			DUNGENI ROAD PROC	EED WITH P75 TO P197 PROCEED TO UMHOHA TAXI RANK.	
12.14		0056326 - QOLOQOLO TO SCOTTBURGH			
	FROM APPROVE TAXI RANK.	ED TAXI RANK LOAD PROCEED WITH P75 PICK	K UP PROCEED WITH F	P197VIA UMZINTO PROCEED WITH P22 TO P23 TO SCOTTBURGH	
12.15		0056327 - SCOTTBURGH TO QOLOQOLO			
		ED TAXI TRANK LOAD PROCEED WITH P23 TO			
12.16		10055990 - QOLOQOLO TO UMZINTO.			
		LO TAXI RANK PICK UP AND PROCEED WITH I			
12.17		10055993 - QOLOQOLO TO PORT SHEPSTONE			
12.11	FROM QOLOQO		WITH LELLOS DRIFT 5	PICK UP AND PROCEED WITH SPOFU ROAD PICK UP AND	



## transport Department:

Department: Transport **Province of KwaZulu-Natal** 

## GAZETTE LGKZNG47-2023-FEB

**REGION: ALL** 

12.18 2209WC2206LS00055991 - QOLOQOLO TO DURBAN.

	FROM QOLOQOLO TAXI RANK PICK UP AND PROCEED WITH P197 ROAD, FROM P19 TO N2 FREEWAY PROCEEDING TO DURBAN JOYNER ROAD DROP OFF ONLY PROCEED TO M35 ROAD DROP OFF ONLY PROCEED WITH PROSPECTON ROAD JOINING OLD MAIN ROAD ISIPINGO JOINING M35 DROP OFF ONLY PROCEED TO R102 DROP OFF ONLY PROCEED WITH HIMALAYA ROAD DROP OFF ONLY PROCEED TO M4 FREEWAY TO DURBAN RANK IN WARWICK AVENUE AND RETURN USING M4 FREEWAY BACK TO N2 DIRECT AND RETURN TO KWA QOLOQOLO.
12.19	2209WC2206LS00055995 - NOMOYI TO DURBAN
	FROM NOMOYI /SNAGQU PICK UP AND PROCEED WITH D955 ROAD PICK UP PROCEED WITH LELLOS DRIFT 5 PICK UP A PROCEED WITH ROAD P75 PICK UP AND PROCEED WITH ROAD P197 INTO UMZINTO TAXI RANK, DROP OFF ONLY WITH ROAD P22 JOIN P23 ROAD INTO SCOTTBURGH TAXI RANK DROP OFF ONLY PROCEED WITH N2 FREEWAY INTO ISIPINGO DROP OFF ONLY, PROCEED WITH JOYNER ROADE DROP OFF ONLY PROCEED WITH M35 DROP OFF ONLY, CROSS PROSPECTON ROAD WITH RANA ROAD DROP OFF ONLY PROCEED WITH M35 DROP OFF ONLY CROSS PROSPECTON ROAD WITH RANA ROAD DROP OFF ONLY PROCEED.
12.20	2209WC2209WC00055992 - QOLOQOLO TO TURTON
	FROM QOLOQOLO PROCEED WITH P75 PICK UP AND PROCEED WITH LELLOS DRIFT 5 PICK UP PROCEED WITH SPOFU ROAD PICK UP AND PROCEED TO TURTON RANK AND LOAD BACK TO QOLOQOLO.

×				0 4 <b>7 7 7 7</b>
2		transport		GAZETTE
9		Department: Transport		LGKZNG47-2023-FEB
-		Province of KwaZulu-Natal		REGION: ALL
1)	Application Nur	nber: APP0151071	2)	Gazette Number: LGKZNG47-2023-FEB
3)	Applicant: KS M		4)	Applicant Address:
	ID NO. 87101758 Association: NE	EWLANDS-WEST TAXI ASSOCIATION		P.O BOX 5003 MANDENI 4490
5)	Existing Licenc ID NO. 75040958	<b>e Holder:</b> SR DLUDLA 971085	6)	Existing Licence Holder Address: WARD 37 881 WESTRICH NEWLANDS WEST 4037
7)	Type of applicat	tion: NORMAL TRANSFER	8)	Operating Licence Number: LGKZN1403002735
9)	Vehicle Type: M		10)	1 X 15 (SEATED) + 0 (STANDING)
11)	Region: GREAT			
12.1	FROM NEWLAN	ONG INTO THE N3, ALONG THE N3 INTO BEREA	O HILLDALE DRIVE,	RIGHT INTO BRIARDALE DRIVE, RIGHT INTO INANDA ROAD, RIGHT UTCH ROAD, INTO ALICE STREET, AND PROCEED TO RANK NO.69
12.2	FROM NEWLANI WEST DRIVE RIG INTO ALPINE RC AND PROCEED	GHT INTO INANDA ROAD (M21)AND ALONG ANY DAD INTO BRICKFIELD ROAD LEFT INTO RAMSA'	OF THE FOLLOWING Y AVENUE, INTO BEF LICE STREET RIGHT	ROUTES WITHIN THE NEWLANDS WEST AREA INTO NEWLANDS 3 ROUTES: I. RIGHT INTO THE N2 LEFT INTO UMGENI ROAD, RIGHT REA ROAD NORTH INTO OLD DUTCH ROAD INTO ALICE STREET 1 INTO SOLDIERS WAY, RIGHT INTO PINE STREET, RIGHT INTO
		ROM PICKING UP ON FORWARD LEG BETWEEN ETWEEN ALPINE AND BRICKFIELD ROAD).	ALPINE ROAD AND	BRICKFIELD ROAD) (RE RESTRICTED FROM SETTING DOWN ON
	UMGENI ROAD,	SOLDIERS WAY, RIGHT INTO PINÈ STŔEET, RIG IG FIELD STREET, LEFT INTO QUEEN STREET, F	HT INTO FIELD STRE	ITO SEA COW ROAD, RIGHT INTO NORTH COAST ROAD, INTO SET, AND PROCEED TO THE TAXI STOP ON FIELD STREET OR STREET, RIGHT INTO ALICE STREET AND PROCEED TO RANK
		ROM PICKING UP ON FORWARD LEG ALONG UN	IGENI ROAD. RE RE	STRICTED FROM SETTING DOWN ON RETURN LEG ALONG UMGENI
	ROAD). ON THE RETUR	N TRIP TO NEWLANDS WEST, NO PASSENGERS	MAY BE SET DOWN	UNTIL REACHING NEWLANDS WEST DRIVE OR BRIARDALE DRIVE.
12.3	2206LA21004R0	0049136 - DURBAN TO NEWLANDS.		
	N2,LEFT INTO T		EFT INTO NEWLAND	DLD STREET, INTO CANONGATE ROAD, INTO THE N3,INTO THE S WEST DRIVE OR BRIARDALE DRIVE AND CONTINUE ALONG ANY
	ALTERNATIVE			
	N2LEFT INTO TH		FT INTO NEWLANDS	ID STREET, INTO CANONGATE ROAD, INTO THE N3INTO THE WEST DRIVE OR BRIARDALE DRIVE AND CONTINUE ALONG ANY
	ALTERNATIVEL	Υ.		
		STOP ON FIELD STREET, ALONG FIELD STREE DFF – RAMP, LEFT INTO INANDA ROAD, LEFT INT		LD STREET, INTO CANONGATE ROAD, INTO N3, INTO N2, LEFT I DRIVE.
	BRIARDALE DRI	VE AND CONTINUE ALONG ANY OF THE NEWLA Y	NDS WEST ROUTES	TO NEWLANDS WEST /WESTRIDGE.
		I STOP ON FIELD STREET, ALONG FIELD STREE (M19), RIGHT INTO THE N2 OFF – RAMP	T INTO ALBERT STR	EET, INTO UMGENI ROAD INTO NORTH COAST ROAD [INTO
	INTO NORTH CO	DAST ROAD, RIGHT INTO SEA COW LAKE ROAD,		AND PROCEED AS IN (1.3).
12.4	FROM NEWLAN PROJECT),INTO		VIA NEWLANDS WES RIGHT INTO INANDA	T PARK REHABILITATION CENTRE(KHULULA HOUSING ROAD, RIGHT INTO THE N2,INTO N3,INTO BEREA ROAD NORTH, LICE STREET.
12.5	KZPRERC27159	35 - NEWLANDS WEST TO UMHLANGA ROCKS		
	PASSENGERS, I M41 OFF-RAMP	LEFT TO 108296 LEFT TO BRIARDALE DRIVE PIC	K UP PASSENGERS, BACK TO THE MAIN F	HILL DRIVE PICK UP PASSENGERS, RIGHT TO 1022507 PICK UP RIGHT TO INANDA ROAD, INTO N2 OFF-RAMP AND TURN RIGHT TO ROAD INTO PALM BOULEVARD, LEFT TO M12, LEFT TO LAGOON
12.6	KZPRERC27159	84 - NEWLANDS WEST TO BESTER		
	PASSENGERS, I	LEFT TO 108296 LEFT TO BRIARDALE DRIVE PIC	K UP PASSENGERS,	RIVE PICK UP PASSENGERS, RIGHT TO 1022507 PICK UP RIGHT TO INANADA ROAD TO M25 (CURNICK NDLOVU HIGHWAY), AD, LEFT TO BRIDGE CITY TAXI RANK AND RETURN ON THE SAME
12.7	KZPRERC27160	33 - NEWLANDS WEST TO KWA MASHU		
		LEFT TO 108296 LEFT TO BRIARDALE DRIVE, LEI		HILL DRIVE PICK UP PASSENGERS, RIGHT TO 1022507 PICK UP , INTO MALANDELA ROAD, RIGHT TO KWA MASHU TAXI RANK AND

		transport		
2		transport Department:		
		Transport		LGKZNG47-2023-FEB
	SALE SALE	Province of KwaZulu-Natal		REGION: ALL
1)		nber: APP0151073	2)	Gazette Number: LGKZNG47-2023-FEB
3)	Applicant: A RA ID NO. 88080750 Association: CH		4)	Applicant Address: 106 ROAD 747 HOUSE MONTFORD CHATSWORTH 4092
5)	Existing Licence ID NO. 6410105	e Holder: BUX NAZIR 175082	6)	Existing Licence Holder Address: 20 BOYNES ROAD OCEAN VIEW CHATSWORTH KWA-ZULU NATAL 4052
7)	Type of applicat	tion: NORMAL TRANSFER	8)	Operating Licence Number: LGKZN1203001802
9)	Vehicle Type: M		10)	1 X 14 (SEATED) + 0 (STANDING)
11)	Region: NINGIZ	MU 2 0050283 - CHATSWORTH TO DURBAN METRO		
	FROM PRIVATE JOYHURST STR LEFT INTO ROA INTO CROSSMC CENTRE AND R	RANKING FACILITIES : CHECKERS CENTRE IN JOYHURST EET, TURN RIGHT INTO CHATSWORTH CIRCLE, LEFT INTO D 701, RIGHT INTO ROAD 751, RIGHT INTO MOORTON DRI IOR DRIVE, LEFT INTO MOORCROSS DRIVE, RIGHT INTO H ETURN ALONG THE SAME ROUTE TO CHECKERS CENTRE	O CROFTDI VE, LEFT II KLAARWAT E IN JOYHU	
12.2		2050287 - CHECKERS CENTRE IN JOYHURST STREET IN C RS CENTRE IN JOYHURST STREET, CHATSWORTH, RIGH		
	FLORENCE NIGI ROAD 1124 UP U DRIVE, RIGHT IN RIGHT INTO ARI INTO COLLIER A RIGHT INTO HIG ROAD, RIGHT IN ALTERNATIVEL' SMITH STREET,	HTINGALE DRIVE, LEFT INTO HIGGINSON HIGHWAY, RIGH JITIL THE CORNER WITH KLAARWATER DRIVE, AND RETI VTO MOORTON DRIVE, LEFT INTO ROAD 751, LEFT INTO R ENA PARK DRIVE, LEFT INTO CHATSWORTH CIRCLE, RIGH VCENUE, RIGHT INTO CHATSWORTH MAIN ROAD, INTO PE GINSON HIGHWAY, INTO GRIMBYS ROAD, LEFT INTO SOL ITO WARWICK AVENUE, RIGHT INTO ALICE STREET, RIGH INTO ALERT STREET, THEN LEFT INTO PRINCE EDWAR INTO SOUTHERN FREEWAY AND RETURN ALONG THE FO	IT INTO CRI URN ALONI ROAD 701, F HT INTO MA ELICAN DRI JTH COAST IT INTO SOI RD STREET DRWARD R	OSSMOOR DRIVE, LEFT INTO MOORCROSS DRIVE, LEFT INTO G ROAD 1124, LEFT INTO MOORCROSS DRIVE, INTO ARENA PARK RIGHT INTO 702, RIGHT INTO ROAD 502, LEFT INTO ROAD 501, AIN STREET, INTO ROAD 301, RIGHT INTO WOODHURST DRIVE, VE, LEFT INTO HOVENSIDE DRIVE, RIGHT INTO IMPALA DRIVE, I ROAD, RIGHT INTO SOUTHERN FREEWAY, LEFT INTO MOORE LDIERS WAY, RIGHT INTO PINE STREET RANK NO. 84 OR INTO RANK 116 AND RETURN ALONG PRINCE ALFRED, INTO
12.3	22064X22064X00	0050284 - CHATSWORTH TOWN CENTRE TO CHATSWORT	Η	
	INTO ERICA AVE ROAD, AND PRO	ENUE, RIGHT INTO SYRINGA AVENUE, LEFT INTO WOOHU CCEED TO LOTUS GARAGE AND RETURN ALONG THE FOF	RST DRIVE	LORENCE NIGHTINGALE DRIVE, LEFT INTO SUNSET AVENUE, LEFT ; RIGHT INTO COLLIER AVENUE, LEFT INTO CHATSWORTH MAIN UTE IN REVERSE TO CHECKERS CENTRE IN JOYHURST STREET.
12.4	22064X22064X00	0050285 - CHATSWORTH TO CHATSWORTH.		
	BULL-BULL DRIN PROCEED INTO	/E, LEFT INTO HAVENSIDE DRIVE, LEFT INTO SUMMERFIE SILVERGLEN SHOPPING MALL AND RETURN ALONG THE	LD ROAD, FORWARD	IOFTDENE DRIVE, RIGHT INTO SILVERGLEN DRIVE, DIRECT INTO LEFT INTO PELICAN DRIVE, LEFT INTO SILVERGLEN DRIVE, AND ) ROUTE IN REVERSE TO CHECKERS IN JOYHURST STREET.
12.5		0050286 - CHECKERS CENTRE IN JOYHURST STREET IN C		
10.0	FROM CHECKERS CENTRE IN JOYHURST STREET, CHATSWORTH, RIGHT INTO MAIN STREET, LEFT INTO CHATSDENE STREET, RIGHT INTO FLORENCE NIGHTINGALE DRIVE, LEFT INTO HIGGINSON HIGHWAY, RIGHT INTO CROSSMOOR DRIVE, LEFT INTO MOORCROSS DRIVE, LEFT INTO ROAD 1124 UP UNTIL THE CORNER WITH KLAARWATER DRIVE, AND RETURN ALONG ROAD 1124, LEFT INTO MOORCROSS DRIVE, LEFT INTO ROAD 1124 UP UNTIL THE CORNER WITH KLAARWATER DRIVE, AND RETURN ALONG ROAD 1124, LEFT INTO MOORCROSS DRIVE, LEFT INTO ROAD 1124 UP UNTIL THE CORNER WITH KLAARWATER DRIVE, AND RETURN ALONG ROAD 1124, LEFT INTO MOORCROSS DRIVE, INTO ARENA PARK DRIVE, RIGHT INTO MOORTON DRIVE, LEFT INTO CHATSWORTH CIRCLE, RIGHT INTO ROAD 701, RIGHT INTO ROAD 501, RIGHT INTO MOODHURST DRIVE, INTO COLLIER AVENUE, RIGHT INTO CHATSWORTH MAIN ROAD, INTO PELICAN DRIVE, LEFT INTO ROAD 301, RIGHT INTO WOODHURST DRIVE, RIGHT INTO HIGGINSON HIGHWAY, INTO GRIMBYS ROAD, LEFT INTO SOUTH COAST ROAD, RIGHT INTO SOUTHERN FREEWAY, LEFT INTO MOORE ROAD, RIGHT INTO WARWICK AVENUE, RIGHT INTO ALICE STREET, RIGHT INTO SOLDIERS WAY, RIGHT INTO PINE STREET RANK NO. 84 OR ALTERNATIVELY INTO ALBERT STREET, THEN LEFT INTO PRINCE EDWARD STREET INTO RANK 116 AND RETURN ALONG PRINCE ALFRED, INTO SMITH STREET, INTO SOUTHERN FREEWAY AND RETURN ALONG THE FORWARD ROUTE IN REVERSE.			
12.6		0050290 - CHATSWORTH CIRCLE TO CHATSWORTH RIDGE		
	CIRCLE, LEFT IN INTO MOORTON MOORCROSS D	ITO CROFTDENE DRIVE, RIGHT INTO MONTDENE DRIVE, I I DRIVE, LEFT INTO ARENA PARK DRIVE , DIRECT INTO MO	LEFT INTO DORCROSS ROAD, PR	OCEED TO CHATSWORTH RIDGE CENTRE AND RETURN ALONG
12.7	22064S22064S00	0050291 - MONTFORD TO MONTFORD		
	RIGHT INTO NA			INTO ROAD 701, RIGHT INTO ROAD 702, RIGHT INTO ROAD 704, LONG THE FORWARD ROUTE IN REVERSE TO RANK NO. 113 AT
12.8	FROM RANK NC CHATSWORTH ( HAVENSIDE DR TO R. K. KHAN F	CIRCLE, RIGHT INTO FLORENCE NIGHTINGALE DRIVE, RIC IVE, RIGHT INTO IMPALA DRIVE, INTO MOBENI HEIGHTS S IOSPITAL IN CHATSWORTH CIRCLE.	GHT INTO V	HEIGHTS SHOPPING CENTRE IN IMPALA DRIVE, RIGHT INTO VESTCLIFF DRIVE, DIRECT INTO PELICAN DRIVE, RIGHT INTO CENTRE AND RETURN ALONG THE FORWARD ROUTE IN REVERSE
12.9	ROUTE 5 ( FROM BY THE TAXI AS			DURBAN) IS LIMITED TO 300 VEHICLES PER DAY TO BE IDENTIFIED ST BE SUBMITTED TO THE BOARD AND THE METRO POLICE ON A

		<b>transport</b> Department: Transport Province of KwaZulu-Natal		GAZETTE LGKZNG47-2023-FEB REGION: ALL
1)	Application Num	<b>1ber:</b> APP0151075	2)	Gazette Number: LGKZNG47-2023-FEB
3)	Applicant: A NC ID NO. 88081060 Association: NC	031089	4)	Applicant Address: P. O BOX 1055 PORT SHEPSTONE 4249
5)	Existing Licence ID NO. NOT APP	• Holder: NOT APPLICABLE ·LICABLE	6)	Existing Licence Holder Address: NOT APPLICABLE
7)	Type of applicat	ion: NEW OPERATING LICENCE	8)	Operating Licence Number: NOTAVAILABLE
9)	Vehicle Type: M	ETERED TAXI	10)	1 X 0-8 (SEATED) + 0 (STANDING)
11)	Region: UGU-OC	GWINI		
12.1	KZPRERC284147	73 - FROM PORT SHEPSTONE CBD TO POINTS WI	THIN THE RADIUS	OF 50KM AND RETURN.

		transport		GAZETTE
5		Department:		LGKZNG47-2023-FEB
4	ALCONOME - SAUT	Transport Province of KwaZulu-Natal		REGION: ALL
1)	Application Nur	nber: APP0151080	2)	Gazette Number: LGKZNG47-2023-FEB
3)	Applicant: T ND ID NO. 87052456 Association: IN/		4)	Applicant Address: A2264 GWABABA AVENUE INANDA NEWTOWN 4032
5)	Existing Licence ID NO. 73042353	e Holder: SP NKUNA 311080	6)	Existing Licence Holder Address: 37 RONALD RD MONTCLAIR KWAZULU NATAL
				4004
7)		tion: RENEWAL AND NORMAL TRANSFER	8)	Operating Licence Number: LGKZN1403001742
9)	Vehicle Type: M		10)	1 X 15 (SEATED) + 0 (STANDING)
11)	Region: GREAT	ER NORTH		
12.1		0054647 - EMTSHEBHENI TO KWA-MASHU CROSSROAI BENI TAXI, RIGHT ALONG M25, RIGHT MALANDELA RO/		CROSSROADS TAXI RANK.
12.2	FROM: EMTSHE	0054662 - EMTSHEBHENI TO KWA-MASHU MENS HOST BENI TAXI RANK TO KWAMASHU MENS HOSTEL RIGHT HE END POINT AT THE INTERSECTION OF JABULA ROA	TO MALAND	ELA ROAD, LEFT INTO MUSA ROAD, LEFT INTO JABULA ROAD AND OZO ROAD.
12.3	EMTSHEBHENI RIGHT MALAND LEFT R102, TUR AROUND AT THI RANK AND RET ROAD, RIGHT IN	ELA ROAD, INTO HANSLET ROAD, RIGHT ABERDARE D N RIGHT PHOENIX HIGHWAY, LEFT R102, RIGHT INANG E RANK AND PROCEED ON IRELAND STREET, RIGHT IN JRN BACK ON THE SAME ROUTE TO VERULAM TAXI RA	IGAAT TAXI R RIVE, RIGHT I DA ROAD, LEF JANDA, RIGHT ANK PROCEE OENIX HIGHV	ANK PROCEED ALONG NTOKOZO ROAD, RIGHT MUSA ROAD, PHOENIX HIGHWAY, PASS MAHATMA GHANDI MEMORIAL HOSPITAL T IRELAND STREET, DROP OFF AT VERULAM TAXI RANK, TURN I R102, LEFT INTO MARKET LANE AND PROCEED TO TONGAAT TAXI D ALONG NTOKOZO ROAD, RIGHT MUSA ROAD, RIGHT MALANDELA VAY, LEFT INTO R102, RIGHT INANDA ROAD, LEFT TURN IRELAND
12.4	FROM EMTSHEE			T TO RAILWAY ROAD,LEFT TO RAILWAY ROAD TO BRIDGE CITY 7 ROAD TAKE LEFT TO M25 BACK TO EMTSHEBHENI TAXI RANK.
12.5	FROM EMTSHEE ROUTE. FROM E		ALMEY MAIN	USE ROAD UNTIL EMEPHINI DAM AND RETURN BACK ON THE SAME E INTERSECTION P138 AND MOLWENI ROAD AT GWALA'S HOUSE

	transport         Department:         Transport         Province of KwaZulu-Natal		GAZETTE LGKZNG47-2023-FEB REGION: ALL
1)	Application Number: APP0151082	2)	Gazette Number: LGKZNG47-2023-FEB
3)	Applicant: TM MSONI ID NO. 5806225726087 Association: MADLALA TAXI OWNERS ASSOCIATION	4)	Applicant Address: P.O 47630 SEA PARK 4241
5)	Existing Licence Holder: NOT APPLICABLE ID NO. NOT APPLICABLE	6)	Existing Licence Holder Address: NOT APPLICABLE
7)	Type of application: NEW OPERATING LICENCE	8)	Operating Licence Number: NOTAVAILABLE
9)	Vehicle Type: MINIBUS	10)	1 X 15 (SEATED) + 0 (STANDING)
11)	Region: UGU-OGWINI		
12.1	1 22067A22067A00052281 - MADLALA TO PORT SHEPSTONE FROM MADLALA TAXI RANK, INTO D686, PASS KWAMHLAHLANE, MADLALA TRIBAL COURT, DENVE ZOAR, IDOMBA, DEH'S TUCK SHOP, EMOYENI STORE, KWAHULLEY AND JOKO, INTO P344 INTO N2 AND PASS MELVILLE, SUNWICH PORT, ANERLEY, SEA PARK UMTENTWENI GOLF COURSE, INTO RYDER STREET AND PROCEED INTO PORT SHEPSTONE. OFFLOAD AND RETURN ALONG FORWARD ROUTE IN RESERVE.		
12.2	220BGM22067A00193646 - KWAMADLALA TO PORT SHEPSTONE FROM KWAMADLALA TAXI RANK TO D940 PICKING UP: ST SOLANUS, SOZABE HIGH SCHOOL, KWAMABHEJE, NTIWA, GWABABENI, ESIKHALENI INTO D365 INTO P198 OFFLOAD, AND PICK UP LOUISIANA, BASTONEDRIFT AND PROCEED ALONG P464 INTO MANDELA DRIVE DIRECT TO PORT SHEPSTONE TAXI RANK OFF LOAD AND RETURN, PICKING UP BACK TO KWAMADLALA TAXI RANK.		

		<b>transport</b> Department: Transport Province of KwaZulu-Natal			GAZETTE LGKZNG47-2023-FEB REGION: ALL
1)	Application Nun	nber: APP0151084	2)		Gazette Number: LGKZNG47-2023-FEB
3)	Applicant: ME M ID NO. 64080954 Association: W/		4)		Applicant Address: VAALKOP WARD 32 LADYSMITH 3370
5)	Existing Licence ID NO. NOT APP	e Holder: NOT APPLICABLE PLICABLE	6)		Existing Licence Holder Address: NOT APPLICABLE
7)	Type of applicat	ion: NEW OPERATING LICENCE	8)		Operating Licence Number: NOTAVAILABLE
9)	Vehicle Type: M		10	)	1 X 15 (SEATED) + 0 (STANDING)
11)	Region: UTHUK	ELA			
12.1	EZIHLABATHINI, VAALKOP, SPAN N11, STRAIGHT ILLING ROAD TA ALTERNATIVE: F SGWEJE SECON EKUVVKENI, TO STREET TO LYL RETURN.	TURN LEFT TO HELPMEKAAR ROAD, SGWÉJE IDIKRONI, BACK TO HELPMEKAAR ROAD TO EKI TO CRAWSHAW STREET, TO LYLLE STREET TU XI RANK AND RETURN. "ROM UITVAL TAXI RANK, ESAMBANENI P361, DI NDARY SCHOOL BACK TO HELPMEKAAR ROAD, WAAIHOEK NOQHAZA, FITTY PARK, BACK TO H LE STREET AND TURN TO PLAZA TAXI RANK (DI	SECONDARY SCH UVUKENI TO WAA RN LEFT TO PLAZ OUGLAS MAWENI TURN LEFT TO SH IELPMEKAAR ROA	HOOL AIHOE ZA TA I HIGH OMSH AD, ST	THOLENI, SLANFORD DOUGLAS, MAHWENI HIGH SCHOOL, , BACK TO HELPMEKAAR ROAD TURN LEFT TO SOMSHOEK K NOQHAZA, FITTY PARK, BACK TO HELMEKAAR ROAD, JOIN XI RANK (DROP OFF AND PICK UP), BACK LYLLE STREET TO I SCHOOL, EZIHLABATHINI, TURN LEFT TO HELPMEKAAR ROAD, HOEK, SPANDITHON, BACK TO HELPMEKAAR ROAD, TO TEDVILLE (DROP OFF AND PICK UP), STRAIGHT TO CRAWSHAW ACK TO LYLLE STREET TO ILLINGS ROAD TAXI RANK AND
12.2	FROM EKUVUKE				TRAIGHT TO CRAWSHAW STREET TOLYLLE STREET, TURN LEFT TO ILLING STREET TAXI RANK AND RETURN ALONG THE SAME
12.3	FROM WAAIHOE	18 - WAAIHOEK TO LADYSMITH EK NOQHAZA TO HELPMEKAAR ROAD N11, CRAI ACK TO LYLLE STREET TO ILLING ROAD TAXI R			T TURN TO PLAZA TAXI RANK DROP OFF AND PICK UP DNG THE SAME ROUTE.
	C.F.C.C., BACK TO MURCHISON	TO HYDE STREET AND FAIRDOUGH STREET, LE	FT TO EGERTON AND CROSS MUR	STRE	FAIRDOUGH STREET, TURN RIGHT TO HYDE STREET INTO EET, RIGHT DIAMANA STREET, CONVENT STREET TURN RIGHT ON TO PORT ROAD, LEFT TO BATTERY STREET, TO HOSPITAL IOP OFF).

		<b>transport</b> Department: Transport Province of KwaZulu-Natal		GAZETTE LGKZNG47-2023-FEB REGION: ALL
1)	Application Nun	nber: APP0151090	2)	Gazette Number: LGKZNG47-2023-FEB
3)	Applicant: KT D ID NO. 69012904 Association: VU		4)	Applicant Address: WARD 16 AMAHLONGWA MISSION UMKOMAAS KWA-ZULU NATAL 4180
5)	Existing Licence ID NO. NOT APF	e Holder: NOT APPLICABLE PLICABLE	6)	Existing Licence Holder Address: NOT APPLICABLE
7)	Type of applicat	ion: NEW OPERATING LICENCE	8)	Operating Licence Number: LGKZN1003001012
9)	Vehicle Type: M	INIBUS	10)	1 X 15 (SEATED) + 0 (STANDING)
11)	Region: UGU-O	GWINI		
12.1	FROM PICK-UP I UNMARKED RO RANK THEN DRI PF P197/3 AND F TURN RIGHT INT REVERSE ROUT FROM UMZINTO ROUTE.	ADS SUCH AS D1109, D1068, D1069, ETC, PROCEED AI VE ALONG ROAD NUMBER P77/0 AND JOIN ROAD NUI 188 THEN SET DOWN PASSENGERS OF DERPARTING TO ROAD NUMBER R16 AND DRIVE BACK USING MAIN TE. TAXI RANK TURN RIGHT INTO MAIN ROAD BECOMING	LONG ROAD NI MBER P197/3 W G TO UMZINTO I ROAD AND TH	IDLAKAPHELI, ETC, THEN TRAVEL ALONG MARKED AND JMBER P77 AND PICK-UP PASSENGERS AT EMSAHWENI TAXI /IICH LEADS TO AMANDAWE JUCTION TAXI RANK AT THE CORNER : DRIVE ALONG P197 /3 BECOMING MAIN ROAD IN UMZINTO AND IEN RIGHT INTO THE TAXI RANK IN UMZINTO. ER P197 /3 THEN DRIVE BACKWARDS USING THE SAME FORWARD
12.2	FROM AMANDAI STATED ABOVE ALTERNATIVELY FROM AMANDAI FREEWAY NORT ALTERNATIVELY DROM AMANDA	IN ROUTE 1. /: WE JUNCTION TAXI RANK PROCEED ALONG ROAD NU TH AND THEN PROCEED AS STATED IN ROUTE 1. /:	JMBER P197/3	NTO N2 FREEWAY TOWARDS NORTH AND DRIVE ALONG AS TURN RIGHT INTO ROAD NUMBER P78 THEN LEFT INTO N2 DRIVE STRAIGHT AND AFTER PASSING SAPPI THEN MAGABHENI

		<b>transport</b> Department: Transport Province of KwaZulu-Natal		GAZETTE LGKZNG47-2023-FEB REGION: ALL
1)	Application Num	<b>1ber:</b> APP0151102	2)	Gazette Number: LGKZNG47-2023-FEB
3)	Applicant: BS M ID NO. 78060807 Association: KW		4)	Applicant Address: P O BOX 955 RICHMOND KWAZULU NATAL 3780
5)	Existing Licence ID NO. 74042856	e Holder: U J MKHIZE 001081	6)	Existing Licence Holder Address: SAME AS RESIDENTIAL 4000
7)	Type of applicat	ion: DECEASED TRANSFER AND NEW OPERATING	8)	Operating Licence Number: LGKZN1503000247
9)	Vehicle Type: M	INIBUS TAXI	10)	1 X 9-16 (SEATED) + 0 (STANDING)
11)	Region: DURBA	N WEST		
12.1	FROM KWANDER INTO THE M1, PF TURN RIGHT INT KWANDENGEZI ROAD, TURN LEI SHEPSTONE RO	ROCEED INTO AND ALONG RICHMOND ROAD, INTO WESTME O ANDERSON STREET TAXI RANK IN PINETOWN, AND RETU TO NEW GERMANY AND RETURN: FROM KWANDENGEZI TA:	EAD AND JRN TO P XI RANK OAD, INT N STREE	
12.2	2206RK21004R00	0048106 - KWANDENGEZI TO DURBAN METRO		
	HIGHWAY IN AN WARWICK AVEN NGEZI TAXI RAN 2.2 FROM KWAN LEFT INTO M1, P WESTERN FREE INTO RUSSEL ST	IK GENERALLY ALONG THE SAME ROOUTE IN THE OPPOSIT DENGEZI TAXI RANK IN TOM-TOM ROAD, RIGHT INTO AND / ROCEED INTO AND ALONG RICHMOND ROAD TO THE ON-R WAY (EAST) INTO OLD DUTCH ROAD, INTO ALICE STREET, I	D, INTO S PROCE E DIREC ALONG C AMP TO INTO SOI	SOUTH COAST ROAD, INTO M7, INTO UMBILO ROAD, INTO ED TO CANNONGATE TAXI RANK, AND RETURN TO KWANDE-

		transport		GAZETTE
2		Department: Transport		LGKZNG47-2023-FEB
	ALTERNAL SALE	Province of KwaZulu-Natal		REGION: ALL
1)	Application Nur	nber: APP0151109	2)	Gazette Number: LGKZNG47-2023-FEB
3)	Applicant: JM B ID NO. 60123056		4)	Applicant Address: P O BOX 267 GEORGEDALE HAMMARSDALE
-	Association: MF	PUMALANGA AND DISTRICT TAXI ASSOCIATION		3710
5)	ID NO. NOT APP	e Holder: NOT APPLICABLE PLICABLE	6)	Existing Licence Holder Address: NOT APPLICABLE
7)	Type of applicat	tion: NEW OPERATING LICENCE	8)	Operating Licence Number: LGKZN1503001420
9)	Vehicle Type: M Region: DURBA		10)	1 X 9-16 (SEATED) + 0 (STANDING)
11) 12.1		0052034 - MPUMALANGA TAXI RANK TO CATO RIDGE AND A	ABBATOI	3
				TURN RIGHT 74095 STREET, TURN LEFT P385 BECOMING R103/P1-
12.2	3, TURN LEFT P	423 / EDDY HAGAN, DRIVE INTO CATO RÍDGE ABBATTOIR T 2052033 - MPUMALANGA – CAMPERDOWN.		
12.2		MPUMALANGA.		
			RDOWN T	AXI RANK – ADJACENT TO CAMPERDOWN STATION (KPC 0021).
		OM CAMPERDOWN TAXI RANK – ADJACENT TO CAMPERDO NK SQUARE, SHEPSTONE, BISHOP, P418, N3, P385 TO MPU		
12.3	22065P22065P00	0052035 - MPUMALANGA TAXI RANK TO UMLAAS ROAD.		
	P385, TURN LEF			TURN LEFT 2011 STREET, TURN RIGHT 74095 STREET, TURN LEFT
	MEYIWA MAIN F			DGE OFF-RAMP – JOIN R103, TURN RIGHT GEORGEDALE ROAD, TOWNSHIP (ALL SECTIONS INCLUDING EMALANGENI).
12.4	22065P2202EN1	0052039 - MPUMALANGA TAXI RANK TO ESTCOURT.		
		/I MPUMALANGA TAXI RANK, TURN RIGHT TO MEYIWA MAIN ET, ALEXANDRA STREET TO ESTCOURT TAXI RANK.	N ROAD, (	GEORGEDALE ROAD, JOIN R103,N3, OFF RAMP ESTCOURT,
	OUTBOUND: FR RIDGE, OFF RAI EMALANGENI).	OM ESTCOURT TAXI RANK – ALEXANDRA STREET – HARDI NK JOIN R103, TURN RIGHT GEORGEDALE ROAD – MEYIM	NG STR VA MAIN I	EET TO R103, JOIN N3 DURBAN, MPUMALANGA, INCHANGA, CATO ROAD TO MPUMALANGA TOWNSHIP (ALL SECTIONS AND
12.5	22065P22019O1	0052040 - MPUMALANGA TAXI RANK TO MATATIELE.		
	PIETERMARITZE	/I MPUMALANGA TAXI RANK, TURN RIGHT TO MEYIWA ROA BURG, AND TURN OFF TO R56 UMLAAS ROAD. OND, IXOPO, UMZIMKHULU, KOSTAD TO OFFLOAD MATATIE		LEFT TO GEORGEDALE ROAD, JOIN R103, N3 TO KET STREET, STATION ROAD, INTO MATATIELE TAXI RANK.
	ROUTE: UMLAA	OM MATATIELE TAXI RANK, STATION ROAD, MARKET ROAL S ROAD, CAMPERDOWN, CATO RIDGE GEORGEDALE TO M		
12.6		0052047 - MPUMALANGA TO WESTMEAD.		
	PASS MARIANH	ILL TOLL PLAZA, LEFT RICHMOND ROAD, LEFT WESTMEAD	ROAD, L	F, TURN RIGHT 74095 STREET, TURN RIGHT P385, TURN RIGHT N3, EFT ALEXANDER ROAD, RIGHT TRAFFORD ROAD, LEFT RICHMOND AND RETURN BACK ON THE SAME ROUTE TO ALL UNITS WITHIN
12.7	22065K2206LS00	0052048 - MPUMALANGA TAXI RANK TO DURBAN.		
	FROM MPUMALANGA TAXI RANK ON MEYIWA MAIN ROAD, TURN LEFT 2011 STREET, TURN RIGHT 74095 STREET, TURN RIGHT P385, TURN RIGHT N3, PASS MARRIANHILL TOLL PLAZA, OR N3, LEFT M13, LEFT OLD MAIN ROAD PINETOWN, RIGHT STAPLETON ROAD, LEFT M13, LEFT N3, TURN LEFT INTO BEREA ROAD NORTH, RIGHT INTO BEREA ROAD, INTO WEST STREET, LEFT TURN RUSSELL STREET AND RANK AT THE INTERSECTION OF RUSSELL STREET AND PINE STREET.			
	ALTERNATIVE P	ROUTE.		
	FROM BEREA ROAD NORTH, INTO OLD DUTCH ROAD, INTO ALICE STREET, TURN RIGHT INTO GREY STREET, BECOMING BROAD STREET, RIGHT TURN SMITH STREET, RIGHT TURN RUSSELL STREET AND PROCEED TO RANK AS ABOVE, RETURN TRIP – FROM RANK AT THE INTERSECTION OF PINE STREET, LEFT TURN INTO N3, FROM THE N3 DRIVE BACKWARDS ON THE SAME ROUTE AS THE FORWARD TRIP.			

		<b>transport</b> Department: Transport Province of KwaZulu-Natal	GAZETTE LGKZNG47-2023-FEB REGION: ALL
12.8	22065P22068T10	0052032 - MPUMALANGA - PIETERMARITZBURG	(VIA CHURCH STREET).
		/ MPUMALANGA, P385, N3, N3/P338 (UMLAAS I KWANA (EAST), BOOM STREET TO BOOM / RE	OAD) INTERCHANGE, N3, MARKET ROAD INTERCHANGE, N3, BHAMBATHA (GREYTOWN), FIEF TAXI TERMINAL (KPC0013).
		OM BOOM / TAXI TERMINAL (KPC0013), BOOM HANGE, N3, P385.	STREET, MASUKWANA STREET (EAST), ECHO ROAD, ORTHMANN, N3, N3/P338 (UMLAAS
	ALTERNATIVE -	INBOUND	
			IPERDOWN TAXI RANK KPX0021, VR PLANK SQUARE, SHEPSTONE, BISHOP, P418, N3 / RCHANGE, N3, BHAMBATHA (GREYTOWN), CHURCH STREET, MASUKWANA (EAST),
	(B) P385, N3, P4 P338 (UMLAAS F		IPERDOWN TAXI RANK KPX 0021), VR PLANK SQUARE, SHEPSTONE, BISHOP, P418, N3 / ERCHANGE, N3, ARMITAGE, CHATTERTON, BOSHOFF, BOOM STREET, RETIEF STREET,
	ALTERNATIVE -	OUTBOUND,	
		ET, MASUKWANA (EAST), ECHO, ORTHMANN, STONE, BISHOP, P418, N3, P385.	N3, N3 / P338 (UMLAAS ROAD) INTERCHANGE, P418, CHURCH STREET, VR PLANK
			IP, ONLY OFFLOADING OF PASSENGERS IS PERMITTED. THE LOADING OF ERMITTED.
12.9	22065P22065P00	0052043 - MPUMALANGA TO HAMMERSDALE	
	TURN KELY ROA		ROAD, TURN LEFT 2011 STREET, TURN RIGHT 74095 STREET, TURN RIGHT P385, RIGHT IDUSTRIES AND RETURN BACK ON THE SAME ROUTE TO ALL UNITS WITHIN
12.10	22065P2206RK0	0052046 - MPUMALANGA TAXI RANK TO PINET	DWN.
	N3, LEFT M13, P	ASS EVERTON, MAYTIME STORES, KLOOF, LE	URN LEFT 2011 STREET, TURN RIGHT 74095 STREET, TURN RIGHT P385, TURN RIGHT FT TURN OLD MAIN ROAD, RIGHT ANDERSON ROAD, LEFT TURN STANFIELD LANE, HE SAME ROUTE TO ALL UNITS WITHIN MPUMALANGA.

		<b>transport</b> Department: Transport Province of KwaZulu-Natal		GAZETTE LGKZNG47-2023-FEB REGION: ALL
1) 3)	Applicant: NR 0 ID NO. 7801245		2) 4)	Gazette Number: LGKZNG47-2023-FEB Applicant Address: P.O BOX 228 HARDING
5)	Existing Licenc ID NO. NOT APP	e Holder: NOT APPLICABLE PLICABLE	6)	4680 Existing Licence Holder Address: NOT APPLICABLE
7) 9)	Vehicle Type: M		8) 10)	<b>Operating Licence Number:</b> NOTAVAILABLE 1 X 15 (SEATED) + 0 (STANDING)
11)	Region: UGU-O			
12.1	FROM AN APPR LIVINGSTONE S AT N2 TURN TO	TREET UNTIL YOU APPROACH LIVINGSTONE HAWKINS S	STREET INTI	ET, UPON REACHING THE INTERSECTION TURN LEFT INTO ERSECTION, TURN RIGHT INTO HAWKINS STREET LEADING TO N2, FF – LOAD ) PROCEED UNTIL YOU REACH MATATIELE TAXI RANK
12.2	FROM APPROV LIVINGSTONE S AT N2 JOIN R56		STREET INT VARDEN VIL	ERSECTION, TURN RIGHT INTO HAWKINS STREET LEADING TO N2 LERS, VEREENINING (DROP & PASS), JOIN M2 TO CARTONVILLE
12.3	· · ·	0150059 - HARDING TO ORKNEY		
	LIVINGSTONE S N2, AT N2 JOIN	R56 PASS UMZIMKULU, IXOPO, RICHMOND, PIETERMARI <sup>-</sup> URN TOWARDS BETLEHEM, PASS BETLEHEM, LANDRY&	STREET IN TZBURG (DF	UPON REACHING THE INTERSECTION TURN LEFT INTO TERSECTION, TURN RIGHT INTO HAWKINS STREET LEADING TO 30P AND PASS), JOIN THE N3 PASS HOWICK, MOOI RIVER, D AND STRAIGHT TO THE TAXI RANK IN ORKNEY AND USE THE
12.4	2100HE6100IN1	0150055 - HARDING TO RUSTENBURG		
	LIVINGSTONE S N2 JOIN R56, PA N1 NORTH GOIN	ASS UMZIMKULU, IXOPO, RICHMOND, PIETERMARITZBUR	STREET IN G (DROP A	UPON REACHING THE INTERSECTION TURN LEFT INTO FERSECTION, TURN RIGHT INTO HAWKINS STREET LEADING N2 AT ND PASS), JOIN N3 TO JOHANNESBURG PROCEED UNTIL YOU JOIN SEED UNTIL JOINING R511 PROCEED TO N4 TO RUSTENBURG TAXI
12.5	22026D11008Z1	0052026 - HARDING TO JOHANNESBURG		
	AND JOIN ALEX VILLIERS, HEIDI	ANDRA ROAD INTO COMMERCIAL STREET IN PIETERMA ELBERG, BOKSBURG, SPRUIT, ALBERTON AND JOINING N	RITZBURG, J M2 TO RISSI	O N2, JOIN R56, PASS UMZIMKHULU, RICHMOND, THORNVILLE, JOIN N3 AND PASS HOWICK, MOOI RIVER, HARRISMITH, WARDEN, K STREET AND TURN RIGHT INTO DE VILLIERS IN JOHANNESBURG IRG. OFFLOAD, LOAD AND RETURN ALONG THE FORWARD ROUTE
12.6	22026D21004R1	0052004 - HARDING TAXI RANK TO DURBAN.		
	UNTIL APPROAG AND TURN TO T ROAD, TURN RI (OFFLOAD & LO YOU JOIN SMIT	CHING LIVINGSTONE <sup>7</sup> HAWKINS STREET INTERSECTION THE RIGHT (EAST) PROCEED AND TURN LEFT INTO JOYN GHT TO OLD MAIN ROAD (TE HUIS), TURN RIGHT TO MOE AD), (SWINTON ROAD), PROCEED TO N2 UNTIL YOU JOII	, TURN RIGH ER ROAD, T BENI ROAD N SMITH ST	G THE INTERSECTION, TURN LEFT INTO LIVINGSTONE STREET TT INTO HAWKINS STREET LEADING TO N2. PROCEED ALONG N2 URN LEFT INTO PROSPECTON ROAD, TURN RIGHT TO WILCOX JOIN HIMALAYAS ROAD (PENDLEBURY ROAD), TO RANK 59A REET, WARWICK AVENUE, OLD DUTCH ROAD, CENTENARY UNTIL IL YOU REACH RANK B. OFFLOAD, LOAD AND RETURN ALONG THE
12.7	22026D22024E1	0052009 - HARDING TAXI RANK TO KOKSTAD.		
	STREET UNTIL	YOU APPROACH THE LIVINGSTONE / HAWKINS STREET I	NTERSECTI	EACHING THE INTERSECTION, TURN LEFT INTO LIVINGSTONE ON TURN RIGHT INTO HAWKINS STREET LEADING TO N2. IVED TAXI RANK IN KOKSTAD TAXI RANK OFFLOAD, LOAD AND
12.8	22026D22026D0	0052007 - HARDING TAXI RANK TO IZINGOLWENI.		
	STREET UNTIL PROCEED ALON OFFLOAD, LOAI	YOU APPROACH THE LIVINGSTONE / HAWKINS STREET I NG N2AND TURN TO THE RIGHT (EAST) PROCEED UNTIL D AND RETURN ALONG THE FORWARD ROUTE IN REVER	NTERSECTI YOU TURN	EACHING THE INTERSECTION YOU TURN LEFT INTO LIVINGSTONE ON; TURN RIGHT INTO HAWKINS STREET LEADING TO N2. TO THE RIGHT INTO APPROVED TAXI RANK IN IZINGOLWENI.
12.9	22026D22026D0	0052010 - HARDING TAXI RANK TO EGUGWINI.		
	STREET UNTIL	APPROACHING THE LIVINGSTONE / HAWKINS STREET IN	TERSECTIO	E LEFT TO UMZIMKULU ROAD AND PROCEED INTO APPROVED
12.10	22026D22026D0	0052011 - HARDING TO KWA-JALI		
	STREET UNTIL	APPROACHING THE LIVINGSTONE / HAWKINS STREET IN	TERSECTIO G TO THE L	CHING THE INTERSECTION, TURN LEFT INTO LIVINGSTONE N; AND TURN RIGHT INTO HAWKINS STREET LEADING TO N2. EFT (WEZA ROAD), PROCEED AGAIN INTO APPROVED TAXI RANK N REVERSE.

		transport		
		transport Department:	-	GAZETTE
S.		Transport	LC	GKZNG47-2023-FEB
	State -	Province of KwaZulu-Nat	al Ri	EGION: ALL
12.11	FROM APPROVE STREET UNTIL A ALONG N2 AND FORWARD ROU	APPROACHING THE LIVINGSTONE / F TURN LEFT (WEST) PROCEEDS INT( TE IN REVERSE.	T TO FIELD STREET UPON REACHING THE INTERSECT JAWKINS STREET INTERSECTION; TURN RIGHT INTO HA D APPROVED TAXI RANK IN IKHWEZI (WEZA ROAD). OFF	WKINS STREET LEADING TO N2. PROCEED
12.12		0052013 - HARDING TAXI RANK TO W		
	STREET UNTIL Y	YOU APPROACH THE LIVINGSTONE / NG N2 AND TURN LEFT (WEZA ROAD)	T TO FIELD STREET UPON REACHING THE INTERSECT HAWKINS STREET INTERSECTION; TURN RIGHT INTO H INTO APPROVED TAXI RANK IN SAWMILL. OFFLOAD, LC	AWKINS STREET LEADING TO N2.
12.13	22026D22026D0	0052014 - HARDING TAXI RANK TO K	NA MBOTHO.	
	STREET UNTIL A	APPROACHING THE LIVINGSTONE / H TURN RIGHT (EAST), PROCEED INTO	T TO FIELD STREET UPON REACHING THE INTERSECT JAWKINS STREET INTERSECTION, TURN RIGHT INTO HA APPROVED TAXI RANK IN KWAMBOTHO. OFFLOAD, LO	WKINS STREET LEADING TO N2. PROCEED
12.14	22026D22026D0	0052015 - HARDING TO SANTOMBE		
	STREET UNTIL A	APPROACHING LIVINGSTONE / HAWM TURN RIGHT (EAST), PROCEED INTO	T TO FIELD STREET UPON REACHING THE INTERSECTION, STREET INTERSECTION, TURN RIGHT INTO HAWKII APPROVED TAXI RANK IN SANTOMBE. OFFLOAD, LOAD	NS STREET LEADING TO N2. PROCEED
12.15	22026D22026D0	0052016 - HARDING TAXI RANK TO N	YUSWA.	
	STREET UNTIL Y PROCEED ALON	YOU APPROACH THE LIVINGSTONE /	T TO FIELD STREET UPON REACHING THE INTERSECT HAWKINS STREET INTERSECTION; TURN RIGHT INTO H CEED INTO APPROVED TAXI RANK IN NYUSWA. OFFLOA	AWKINS STREET LEADING TO N2.
12.16	22026D22026D0	0052017 - HARDING TO RIETVLEI		
	STREET UNTIL A ALONG N2 AND	APPROACHING THE LIVINGSTONE/H/	T TO FIELD STREET UPON REACHING THE INTERSECTI WKINS STREET INTERSECTION; TURN RIGHT INTO HAV YOU JOIN R56 (MANUBER) AND TURN RIGHT AND PROC E FORWARD ROUTE IN REVERSE.	WKINS STREET LEADING TO N2. PROCEED
12.17	22026D22026D0	0052018 - HARDING TO NGUNJINI		
	STREET UNTIL Y PROCEED ALON	YOU APPROACH THE LIVINGSTONE / NG N2 AND TURN LEFT AND PROCEE	T TO FIELD STREET UPON REACHING THE INTERSECT HAWKINS STREET INTERSECTION; TURN RIGHT INTO H D UNTIL YOU TURN TO THE RIGHT AT SINGISI ROAD AN THE FORWARD ROUTE IN REVERSE.	AWKINS STREET LEADING TO N2.
12.18	22026D22026D0	0052019 - HARDING TO KWA-GQIGQA		
	UNTIL APPROAD	CHING THE LIVINGSTONE / HAWKINS LEFT AND PROCEED ALONG BIZANA	T TO FIELD STREET UPON REACHING THE INTERSECT STREET INTERSECTION, TURN RIGHT INTO HAWKINS S ROAD UNTIL YOU TURN TO THE LEFT TO KWA-GQIGQA N ALONG THE FORWARD ROUTE IN REVERSE.	STREET LEADING TO N2. AT HAWKINS
12.19	22026D22026D0	0052020 - HARDING TO KWAMACHI		
	LEFT INTO LIVIN ROAD UNTIL YO	IGSTONE STREET UNTIL YOU APPRO	FIELD STREET UPON REACHING THE LIVINGSTONE / FI DACH THE LIVINGSTONE / HAWKINS STREET YOU TURN I ROAD P58 AND PROCEED INTO APPROVED TAXI RANK	TO THE LEFT AND PROCEED WITH BIZANA
12.20	22026D22026D0	0052021 - HARDING TO UMZIMKHULU		
		ED TAXI RANK IN HARDING PROCEEL AND RETURN ALONG THE FORWAR	) ALONG HAWKINS STREET INTO N2, JOIN R56 TO APPR ID ROUTE IN REVERSE.	OVED TAXI RANK UMZIMKHULU.
12.21	22026D22026D0	0052022 - HARDING TO BIZANA.		
		PROVED TAXI RANK IN BIZANA IN TH	LONG HAWKINS STREET INTO N2, PROCEED UNTIL YOU IE EASTERN CAPE. OFFLOAD, LOAD AND RETURN ALON	
12.22	THEN TURN LEF		NK IN HARDING PROCEED ALONG HAWKINS STREET IN V LEFT INTO R61 (PHAKADE) PROCEED INTO APPROVED ID ROUTE IN REVERSE.	
	ALTERNATIVELY HARDING.	Y: TURN AT MAGUSHENI (R61) TOWA	RDS BIZANA, TURN LEFT AND JOIN HARDING ROAD AT	THE NOMLACU TURN OFF PROCEED TO
12.23	AND TURN LEFT FLAGSTAFF (DR	TOWARDS UMTATA AND TURN LEF	NK IN HARDING PROCEED ALONG HAWKINS STREET IN T INTO R61 (PHAKADE) PROCEDD AND TURN RIGHT AT .USIKISIKI TAXI RANK. OFFLOAD, LOAD AND RETURN AI RDS BIZANA, TURN LEFT AND JOIN HARDING ROAD AT T	MAGUSHENI AND PROCEED TO LONG THE FORWARD ROUTE IN REVERSE.
12.24		0052029 - FROM THUTHUKANI (HARD ENGERS EN ROUTE.	ING) TAXI RANK TO POINTS WITHIN THE PROVINCE OF	KZN ONLY. NO PICKING UP OR SETTING
12.25		0052006 - HARDING TO PORT SHEPS	TONE	
	UNTIL APPROAC ALONG N2, TUR	CHING THE LIVINGSTONE / HAWKINS	) FIELD STREET UPON REACHING THE INTERSECTION, STREET INTERSECTION, AND TURN RIGHT INTO HAWK ED TO APPROVED TAXI RANK IN PORT SHEPSTONE. OF	INS STREET LEADING TO N2. PROCEED

		<b>transport</b> Department: Transport Province of KwaZulu-Natal	GAZETTE LGKZNG47-2023-FEB REGION: ALL	
12.26	12.26 22026D22068T10052008 - HARDING TAXI RANK TO PIETERMARITZBURG. FROM HARDING TAXI RANK, TURN LEFT TO FIELD STREET, UPON REACHING THE INTERSECTION, TURN LEFT INTO LIVINGSTONE STREET UNTIL APPROACHING THE LIVINGSTONE / HAWKINS STREET INTERSECTION AND TURN RIGHT INTO HAWKINS STREET LEADING TO N2. AT N2, TURN TO TH LEFT (WEST) PROCEED UNTIL TURNING RIGHT TO R56. PROCEED ALONG R56 AND PASS UMZIMKLU, IXOPO, RICHMOND, AND AT PIETERMARITZBURG EITHER TURN LEFT INTO COLLEGE ROAD OR TURN LEFT INTO COMMERCIAL ROAD UNTIL JOINING LONGMARKET STREET INTO APPROVED TAXI RANK IN PIETERMARITZBURG. OFFLOAD, LOAD AND RETURN ALONG THE FORWARD ROUTE IN REVERSE. ONLY DROP OFF AT MZIMKHULU, IXOPO AND RICHMOND.			
12.27	FROM APPROVE	ANDRA ROAD INTO COMMERCIAL STREET IN PIE ILEHEM, SENEKAL, WINBURG, JOIN R73 TO VIRG	WKINS STREET INTO N2, JOIN R56, PASS UMZIMKHULU, RICHMOND, THORNVILLE, TERMARITZBURG, JOIN N3 AND PASS HOWICK, MOOI RIVER, HARRISMITH, JOIN N5 INIA INTO WELKOM TAXI RANK. OFFLOAD, LOAD AND RETURN ALONG THE FORWARD	

		transport				GAZETT	<b>C</b>
2		Department:	_			GALLII .GKZNG47-2023-	—
4		Transport Province of KwaZulu-Na	tal			REGION: ALL	
1)	Application Num	nber: APP0151111	2)		Gazette Number:	_GKZNG47-2023-FEB	
	Applicant: NR G		2) 4)		Applicant Address		
	ID NO. 78012455 Association: TH	534080 IUTHUKANI TAXI ASSOCIATION	(HARDING)		P.O BOX 228 HARDING		
					4680		
	Existing Licence ID NO. NOT APP	e Holder: NOT APPLICABLE PLICABLE	6)		Existing Licence H NOT APPLICABLE		
7)	Type of applicat	tion: NEW OPERATING LICENCI	E 8)		Operating Licence	Number: NOTAVAIL	ABLE
	Vehicle Type: M		10	))	1 X 15 (SEATED) +	0 (STANDING)	
<u> </u>	Region: UGU-O						
12.1		0150038 - HARDING TO MATATIELE					
	LIVINGSTONE S AT N2 TURN TO	OVED TAXI RANK IN HARDING EXIT TREET UNTIL YOU APPROACH LIVII LEFT (WEST), PROCEED VIA KOKS <sup>-</sup> AME ROUTE ON RETURN.	NGSTONE HAWKINS STREET	INTE	RSECTION, TURN RIG	HT INTO HAWKINS STR	REET LEADING TO N2,
12.2	2100HE61002P1	0150056 - HARDING TO CARLETON	/ILLE (NW)				
	LIVINGSTONE S AT N2 JOIN R56,	ED TAXI RANK IN HARDING EXIT AN TREET UNTIL YOU APPROACH LIVII PASS UMZIMKULU, IXOPO, MOOI R DP & PASS) JOIN M2 TO CARLETON	NGSTONE /HAWKINS STREET RIVER, HARRISMITH, WARDEN	INTE	RSECTION, TURN RIG ERS, VEREENINING (	GHT INTO HAWKINS ST	REET LEADING TO N2
12.3	2100HE6100G71	0150059 - HARDING TO ORKNEY					
	LIVINGSTONE S N2, AT N2 JOIN I	ED TAXI RANK IN HARDING EXIT AN TREET UNTIL YOU APPROACH LIVII 756 PASS UMZIMKULU, IXOPO, RICI JRN TOWARDS BETLEHEM, PASS B N RETURN.	NGSTONE / HAWKINS STREE HMOND, PIETERMARITZBURG	FINTI G (DR)	ERSECTION, TURN RI OP AND PASS), JOIN	GHT INTO HAWKINS ST THE N3 PASS HOWICK,	REET LEADING TO MOOI RIVER,
12.4	2100HE6100IN10	150055 - HARDING TO RUSTENBUR	łG				
	LIVINGSTONE S N2 JOIN R56, PA N1 NORTH GOIN	ED TAXI RANK IN HARDING EXIT AN TREET UNTIL YOU APPROACH LIVII SS UMZIMKULU, IXOPO, RICHMONU IG PASS BOKSBURG, JOIN N1 TO PI THE SAME ROUTE ON RETURN.	NGSTONE / HAWKINS STREE D, PIETERMARITZBURG (DRO	r inti P Ani	ERSECTION, TURN RI D PASS), JOIN N3 TO	GHT INTO HAWKINS ST JOHANNESBURG PROC	REET LEADING N2 AT
12.5	22026D11008Z10	0052026 - HARDING TO JOHANNESB	BURG				
	AND JOIN ALEXA	OVED TAXI RANK HARDING PROCE ANDRA ROAD INTO COMMERCIAL S LBERG, BOKSBURG, SPRUIT, ALBE RANK AND PROCEED INTO APPRO	TREET IN PIETERMARITZBUR ERTON AND JOINING M2 TO R	rg, jo Issik	DIN N3 AND PASS HO	WICK, MOOI RÍVER, HAI RIGHT INTO DE VILLIER	RRIŚMITH, WARDEN, IS IN JOHANNESBURG
12.6	22026D21004R1	0052004 - HARDING TAXI RANK TO I	DURBAN.				
	UNTIL APPROAC AND TURN TO T ROAD, TURN RIG (OFFLOAD & LO	I RANK IN HARDING , TURN LEFT T( >HING LIVINGSTONE / HAWKINS STI HE RIGHT (EAST) PROCEED AND TI GHT TO OLD MAIN ROAD (TE HUIS), AD), (SWINTON ROAD), PROCEED T 1 STREET, WARWICK AVENUE, OLD TE IN REVERSE.	REET INTERSECTION, TURN URN LEFT INTO JOYNER ROA TURN RIGHT TO MOBENI RO TO N2 UNTIL YOU JOIN SMITH	RIGH D, TU AD JO I STR	T INTO HAWKINS STR JRN LEFT INTO PROS DIN HIMALAYAS ROAI EET, WARWICK AVEN	EET LEADING TO N2. P PECTON ROAD, TURN F D (PENDLEBURY ROAD) IUE, OLD DUTCH ROAD	ROCEED ALONG N2 RIGHT TO WILCOX ), TO RANK 59A , CENTENARY UNTIL
12.7	22026D22024E10	0052009 - HARDING TAXI RANK TO P	KOKSTAD.				
	STREET UNTIL Y PROCEED ALON	ED TAXI RANK IN HARDING TURN LE (OU APPROACH THE LIVINGSTONE IG N2 AND TURN LEFT (WEST) JOIN & THE FORWARD ROUTE IN REVERS	/ HAWKINS STREET INTERSE I R56 AND PROCEED INTO AP	CTIC	N TURN RIGHT INTO	HAWKINS STREET LEA	DING TO N2.
12.8	22026D22026D0	0052007 - HARDING TAXI RANK TO I	ZINGOLWENI.				
	STREET UNTIL Y PROCEED ALON	ED TAXI RANK IN HARDING, TURN L (OU APPROACH THE LIVINGSTONE IG N2AND TURN TO THE RIGHT (EA ) AND RETURN ALONG THE FORWA	/ HAWKINS STREET INTERSE ST) PROCEED UNTIL YOU TU	CTIC	N; TURN RIGHT INTO	HAWKINS STREET LEA	DING TO N2.
12.9	22026D22026D0	0052010 - HARDING TAXI RANK TO E	Egugwini.				
	STREET UNTIL A	ED TAXI RANK IN HARDING TURN LE APPROACHING THE LIVINGSTONE / IG N2 AND TURN TO THE RIGHT, PF UGWINI. OFFLOAD, LOAD AND RETI	HAWKINS STREET INTERSEC		I; TURN RIGHT INTO H LEFT TO UMZIMKULU	AWKINS STREET LEAD	DING TO N2.
12.10	22026D22026D0	0052011 - HARDING TO KWA-JALI					
	STREET UNTIL A	ED TAXI RANK IN HARDING TURN LE APPROACHING THE LIVINGSTONE / IG N2 AND TURN LEFT (WEST), PRO 62). OFFLOAD, LOAD AND RETURN	HAWKINS STREET INTERSED DCEED UNTIL TURNING TO TH	TION	I; AND TURN RIGHT IN FT (WEZA ROAD), PR	NTO HAWKINS STREET	LEADING TO N2.

		Transnort		
27		transport Department:		GAZETTE
R		Transport		LGKZNG47-2023-FEB
	Normal State	Province of KwaZulu-Nata	I	REGION: ALL
12.11	FROM APPROVE	APPROACHING THE LIVINGSTONE / HA TURN LEFT (WEST) PROCEEDS INTO	WKINS STREET INTERSECTION; TURN RIGHT	ERSECTION, YOU TURN LEFT INTO LIVINGSTONE INTO HAWKINS STREET LEADING TO N2. PROCEED VAD). OFFLOAD, LOAD AND RETURN ALONG THE
12.12	22026D22026D00	0052013 - HARDING TAXI RANK TO WE	ZA SAWMILL.	
	STREET UNTIL Y	YOU APPROACH THE LIVINGSTONE / H IG N2 AND TURN LEFT (WEZA ROAD) II	TO FIELD STREET UPON REACHING THE INT IAWKINS STREET INTERSECTION; TURN RIGH NTO APPROVED TAXI RANK IN SAWMILL. OFFI	
12.13	22026D22026D00	0052014 - HARDING TAXI RANK TO KW	A MBOTHO.	
	STREET UNTIL A	APPROACHING THE LIVINGSTONE / HA TURN RIGHT (EAST), PROCEED INTO /		ERSECTION TURN LEFT INTO LIVINGSTONE INTO HAWKINS STREET LEADING TO N2. PROCEED .OAD, LOAD AND RETURN ALONG THE FORWARD
12.14	22026D22026D00	0052015 - HARDING TO SANTOMBE		
	STREET UNTIL A	APPROACHING LIVINGSTONE / HAWKIN TURN RIGHT (EAST), PROCEED INTO /		ERSECTION, TURN LEFT INTO LIVINGSTONE D HAWKINS STREET LEADING TO N2. PROCEED AD, LOAD AND RETURN ALONG THE FORWARD
12.15	22026D22026D00	0052016 - HARDING TAXI RANK TO NYU	JSWA.	
	STREET UNTIL Y	YOU APPROACH THE LIVINGSTONE / H IG N2 AND TURN RIGHT (EAST), PROC	TO FIELD STREET UPON REACHING THE INT AWKINS STREET INTERSECTION; TURN RIGH EED INTO APPROVED TAXI RANK IN NYUSWA	
12.16	22026D22026D00	0052017 - HARDING TO RIETVLEI		
	STREET UNTIL A ALONG N2 AND RIETVLEI. OFFLO	APPROACHING THE LIVINGSTONE/HAV TURN LEFT (WEZA) PROCEED UNTIL Y OAD, LOAD AND RETURN ALONG THE	OU JOIN R56 (MANUBER) AND TURN RIGHT A	ERSECTION, TURN LEFT INTO LIVINGSTONE INTO HAWKINS STREET LEADING TO N2. PROCEED IND PROCEED INTO APPROVED TAXI RANK IN
12.17	22026D22026D00	0052018 - HARDING TO NGUNJINI		
	STREET UNTIL Y PROCEED ALON	YOU APPROACH THE LIVINGSTONE / H	AWKINS STREET INTERSECTION; TURN RIGH UNTIL YOU TURN TO THE RIGHT AT SINGISI F	ERSECTION, YOU TURN LEFT INTO LIVINGSTONE IT INTO HAWKINS STREET LEADING TO N2. ROAD AND PROCEED INTO APPROVED TAXI RANK
12.18	22026D22026D00	0052019 - HARDING TO KWA-GQIGQA		
	UNTIL APPROAD	CHING THE LIVINGSTONE / HAWKINS S LEFT AND PROCEED ALONG BIZANA R		
12.19	22026D22026D00	0052020 - HARDING TO KWAMACHI		
	LEFT INTO LIVIN ROAD UNTIL YO	IGSTONE STREET UNTIL YOU APPROA	CH THE LIVINGSTONE / HAWKINS STREET YO	TONE / FIELD STREET INTERSECTION, YOU TURN OU TURN TO THE LEFT AND PROCEED WITH BIZANA AXI RANK. OFFLOAD, LOAD AND RETURN ALONG
12.20	22026D22026D00	0052021 - HARDING TO UMZIMKHULU.		
		ED TAXI RANK IN HARDING PROCEED A AND RETURN ALONG THE FORWARD	ALONG HAWKINS STREET INTO N2, JOIN R56 <sup>-</sup> ) ROUTE IN REVERSE.	TO APPROVED TAXI RANK UMZIMKHULU.
12.21	22026D22026D00	0052022 - HARDING TO BIZANA.		
		PROVED TAXI RANK IN BIZANA IN THE		NTIL YOU JOIN GUNDRIFT/BIZANA, AND TURN LEFT IRN ALONG THE FORWARD ROUTE FORWARD
12.22	THEN TURN LEF		LEFT INTO R61 (PHAKADE) PROCEED INTO AF	REET INTO N2, PROCEED TOWARDS KOKSTAD PPROVED TAXI RANK IN FLAGSTAFF.
	ALTERNATIVELY HARDING.	: TURN AT MAGUSHENI (R61) TOWAR	DS BIZANA, TURN LEFT AND JOIN HARDING R	OAD AT THE NOMLACU TURN OFF PROCEED TO
12.23	AND TURN LEFT FLAGSTAFF (DR ALTERNATIVELY TO HARDING.	TOWARDS UMTATA AND TURN LEFT OP OFF), PROCEED ALONG R61 TO LU / TURN AT MAGUSHENI (R61) TOWARI	INTO R61 (PHAKADE) PROCEDD AND TURN R JSIKISIKI TAXI RANK. OFFLOAD, LOAD AND RE JS BIZANA, TURN LEFT AND JOIN HARDING R(	ETURN ALONG THE FORWARD ROUTE IN REVERSE. OAD AT THE NOMLACU TURN OFF AND PROCEED
12.24		0052029 - FROM THUTHUKANI (HARDIN ENGERS EN ROUTE.	IG) TAXI RANK TO POINTS WITHIN THE PROVI	INCE OF KZN ONLY. NO PICKING UP OR SETTING
12.25		0052006 - HARDING TO PORT SHEPSTO	DNE	
	UNTIL APPROAC	CHING THE LIVINGSTONE / HAWKINS S N TO THE RIGHT (EAST) AND PROCEE	TREET INTERSECTION, AND TURN RIGHT INT	ECTION, TURN LEFT INTO LIVINGSTONE STREET O HAWKINS STREET LEADING TO N2. PROCEED TONE. OFFLOAD, LOAD AND RETURN ALONG THE

		<b>transport</b> Department: Transport Province of KwaZulu-Natal	GAZETTE LGKZNG47-2023-FEB REGION: ALL	
12.26	12.26 22026D22068T10052008 - HARDING TAXI RANK TO PIETERMARITZBURG. FROM HARDING TAXI RANK, TURN LEFT TO FIELD STREET, UPON REACHING THE INTERSECTION, TURN LEFT INTO LIVINGSTONE STREET UNTIL APPROACHING THE LIVINGSTONE / HAWKINS STREET INTERSECTION AND TURN RIGHT INTO HAWKINS STREET LEADING TO N2. AT N2, TURN TO LEFT (WEST) PROCEED UNTIL TURNING RIGHT TO R56. PROCEED ALONG R56 AND PASS UMZIMKULU, IXOPO, RICHMOND, AND AT PIETERMARITZBURG EITHER TURN LEFT INTO COLLEGE ROAD OR TURN LEFT INTO COMMERCIAL ROAD UNTIL JOINING LONGMARKET STREET IN APPROVED TAXI RANK IN PIETERMARITZBURG. OFFLOAD, LOAD AND RETURN ALONG THE FORWARD ROUTE IN REVERSE. ONLY DROP OFF AT MZIMKHULU, IXOPO AND RICHMOND.			
12.27	FROM APPROVE	ANDRA ROAD INTO COMMERCIAL STREET IN PIETERMA HLEHEM, SENEKAL, WINBURG, JOIN R73 TO VIRGINIA INT	STREET INTO N2, JOIN R56, PASS UMZIMKHULU, RICHMOND, THORNVILLE, RITZBURG, JOIN N3 AND PASS HOWICK, MOOI RIVER, HARRISMITH, JOIN N5 O WELKOM TAXI RANK. OFFLOAD, LOAD AND RETURN ALONG THE FORWARD	

		transport		GAZETTE	
Q		Department:		LGKZNG47-2023-FEB	
4		Transport <b>Province of KwaZulu-Natal</b>		REGION: ALL	
1)	Application Nur	nber: APP0151112	2)	Gazette Number: LGKZNG47-2023-FEB	
3)	Applicant: EM k ID NO. 68061353 Association: NY		4)	Applicant Address: P.O BOX 42803 PORT SHEPSTONE 4240	
5)	Existing Licence ID NO. NOT APP	e Holder: NOT APPLICABLE PLICABLE	6)	Existing Licence Holder Address: NOT APPLICABLE	
7)		tion: NEW OPERATING LICENCE	8)	Operating Licence Number: NOTAVAILABLE	
9)	Vehicle Type: M Region: UGU-O		10)	1 X 15 (SEATED) + 0 (STANDING)	
11) 12.1		0054999 - NYANDEZULU TO PORT SHEPSTONE			
	NYANDEZUU TAXI RANK, MBUTHWENI, SHABENI, THINGWANA RIVER, DAFELENI STORE ROAD A442, MAPHUMULO, NKOMO, DLANGENI ESIKHALENI, NDUMENI FARM TURN OFF DIP TANK, WESELI, BHULUNGA, THAFENI KWAHLONGWA, BHEQU, BRIDGE, INSINGIZI SCHOOL D1055 BACK TO P55 PROCEED TO PORT SHEPSTONE USING PARAGRAPH 01 DIRECT AND RETURN NYANDEZULU P55 PROCEED TO PORT SHEPSTONE TURN RIGHT TO KWAMAMTOLO STORE ROAD A2408, SHIBE TO MASELE, MBELE MKHIZE, MATOTO TURN AROUND PROCEED AND JOIN P55 TO PORT SHEPSTONE TAXI RANK.				
12.2	22067A22067A0	0055002 - ESIGQONGWENI TO PORT SHEPSTONE	Ξ		
	ESIGQOKWENI CRÈCHE, MACHI, TURN RIGHT INTO P55 INYANDEZULU KWANTAKA, BOMELA CHURCH, FAITH MISSION, KWATATA, NQOKO BOTTLE STORE, MDLUNGWANA, SANGWENI, RANK, BETINIA, SPORT GROUND, KLUSNER FARM SETTLEMENT STORE, TURN LEFT IZOTSHA ROBOTS, ZEST, APOSTOLIDEN, MEMEZI, NORWEGIAN CHURCH, KZT JOIN N2 MARBURG AND TURN RIGHT INTO MANDELA DRIVE, BATES, PORT SHEPSTONE TAXI RANK DIRECT AND RETURN.				
12.3	22067A2206EZ0	0055003 - ESIGQONGWENI TO MARGATE			
	FROM ESIGQOKWENI CRÈCHE MACHU TURN RIGHT INTO P55 INYANDEZULU KWANTAKA, BOMELA CHURCH, FAITH MISSION, KWATATA, NQOKO BOTTLE STORE, MDLUNGWANA, SANGWENI RANK, BETINA SPORT GROUND, KLUSNER FARM SETTLEMENT STORE, GO THROUGH IZOTSHA ROBOTS, KWAFOSI, SOUTH COAST MALL, JOIN R620. SHELLY BEACH BUS STOP, UNION MOTORS, ST MITCHEL, UVONGO BUS STOP, DOUGLAS MITCHEL, BIRD PARK DROP OFF, FEDERATED TIMBERS, MANABA, LUCKY LOMATI, MIDAS, TURN LEFT AT ROBOT INTO MARINE DRIVE, MARGATE HOTEL, MARGATE SANDS, TURN RIGHT INTO UPLAND ROAD AND TURN RIGHT INTO ERASMUS ROAD, SAPS, AND TURN LEFT INTO R620 TO MARGATE TAXI RANK DIRECT AND RETURN USING THE SAME ROUTE.				
12.4	2206EZ2206EZ0	0055001 - SANGWENI TO MARGATE			
	BOUNDARY TUP	RN AROUND TO P55 TOWARDS, MARGATE DIREC		GUMBI, MTOLO PICK UP, NKOSI NDWALANE, IZOTSHA RIVER	
12.5	2206F42206EZ00	0055000 - NYANDEZULU TO MARGATE			
	TAXI RANK, BET	HANI SPORT GROUND, BUYANI, CROSS ROBOTS	S P55, FOSI, SHELLY P, DOUGLAS MITCHI	LEMBE FLUSNERS FARM, STAND PIPE, MSIKABA A2410, SANGWENI 'BEACH BUS STOP, TURN RIGHT AND JOIN R620. PICK & PAY, EL BIRD PARK DROP OFF, FEDERATED TIMBERS, MANABA, LUCKYS	
12.6	2206LS22067A10	0054998 - GUGULETHU TO PORT SHEPSTONE			
	CHURCH, FAITH	I CHURCH, KWATATA, NQOKO BOTTLE STORE, M TORE, TURN LEFT IZOTSHA ROBOTS, ZEST, APC	IDLUNGWANA, SAN STODEN, MEMEZI, I	P55 NORTON FARM. NYANDEZULU RANK, KWANTAKA, BOMELA GWENI RANK, BETENIA, SPORT GROUND, FLUSNER FARM NORWEGIAN CHURCH, KZT, JOIN N2 MARBURG AND TURN RIGHT I INTO PORT SHEPSTONE RANK DIRECT AND RETURN.	
	(THESE ARE PIC	CKING AND DROPPINGS).			
	ALTERNATIVE 1				
	MADLALA, MAN	SFIELD FARM, LAYNETTE ROAD, D178 MCHUNU	STORE, MBUMBAZI,	PADDOCK ROAD, TURN LEFT AT PLANGWENI, MATHANGE, TURN OFF NORTON FARM, NYANDEZULU TAXI RANK, PROCEED TREET TO PORT SHEPSTONE TAXI RANK DIRECT AND RETURN.	
	ALTERNATIVE 2	L.			
	GUGULETHU D916 OKHALWENI SPORT GROUNDS, COMMUNITY HALL ESIKHALENI, MZINDLE, KWA MAFU, NO1. THINGWANA BRIDGE, MADWALENI, MZINDLE, KWA MAFU, NO. 1 THINGWANA BRIDGE, MADWALENI, KWAMAFU NO.2, RAILWAY TRACKING TURN RIGHT P55 USING ROUTE STATE ON PARAGRAPH 02.				
	ALTERNATIVE 3	ι.			
	ALTERNATIVE 3. GUGULETHU D916 OKHALWENI, MADLALA, NSANGWINI, MADLALA TURN RIGHT TO P55 NYANDEZULU, KWANTAKA, BOMELA, KWATATA, ASSEMBLIES OF GOD, SANGWENI, BUYANI, CROSS IZOTSHA ROBOTS P55, FOSI, TURN LEFT MYOLA, DRIVE INN, MC DONALD FARM, NASH GARAGE, BOBOYI RIVER, OSLO BEACH 01, OLSO BEACH 02, DAWN VIEW, SHIP WRECK, HOSPITAL, CORNER STREET, MCARTHUR STREET REYNOLD STREET, DENNIS SHEPSTONE STREET, QUARRY ROAD CROSS ROBOT AT NELSON MANDELA DRIVE INTO RIDER STREET INTO PORT SHEPSTONE TAXI RANK DIRECT AND RETURN.				

		transport		GAZETTE	
2		Department:			
		Transport		REGION: ALL	
	ANNE ANNE	Province of KwaZulu-Natal			
' <b>'</b>	••	nber: APP0151115	2)	Gazette Number: LGKZNG47-2023-FEB	
-,	Applicant: MI SI ID NO. 62070855	513088	4)	Applicant Address: 20 SWINTON ROAD	
	Association: TH	UTHUKANI TAXI ASSOCIATION (HARDING)		MOBENI 4052	
	Existing Licence ID NO. NOT APP	e Holder: NOT APPLICABLE PLICABLE	6)	Existing Licence Holder Address: NOT APPLICABLE	
7)	Type of applicat	ion: NEW OPERATING LICENCE	8)	Operating Licence Number: NOTAVAILABLE	
	Vehicle Type: M		10)	1 X 15 (SEATED) + 0 (STANDING)	
	Region: UGU-O				
12.1		0150038 - HARDING TO MATATIELE			
	LIVINGSTONE S AT N2 TURN TO	TREET UNTIL YOU APPROACH LIVINGSTONE HAWKINS	STREET INTE	ET, UPON REACHING THE INTERSECTION TURN LEFT INTO ERSECTION, TURN RIGHT INTO HAWKINS STREET LEADING TO N2, FF – LOAD ) PROCEED UNTIL YOU REACH MATATIELE TAXI RANK	
12.2	2100HE61002P10	0150056 - HARDING TO CARLETONVILLE (NW)			
	LIVINGSTONE S AT N2 JOIN R56,	ED TAXI RANK IN HARDING EXIT AND TURN LEFT TO FIEL TREET UNTIL YOU APPROACH LIVINGSTONE /HAWKINS PASS UMZIMKULU, IXOPO, MOOI RIVER, HARRISMITH, I OP & PASS) JOIN M2 TO CARLETON TAXI RANK AND ON I	STREET INT	ERSECTION, TURN RIGHT INTO HAWKINS STREET LEADING TO N2 LERS, VEREENINING (DROP & PASS), JOIN M2 TO CARTONVILLE	
12.3	2100HE6100G71	0150059 - HARDING TO ORKNEY			
	FROM APPROVED TAXI RANK IN HARDING EXIT AND TURN LEFT TO FIELD STREET, UPON REACHING THE INTERSECTION TURN LEFT INTO LIVINGSTONE STREET UNTIL YOU APPROACH LIVINGSTONE / HAWKINS STREET INTERSECTION, TURN RIGHT INTO HAWKINS STREET LEADING TO N2, AT N2 JOIN R56 PASS UMZIMKULU, IXOPO, RICHMOND, PIETERMARITZBURG (DROP AND PASS), JOIN THE N3 PASS HOWICK, MOOI RIVER, HARRISMITH, TURN TOWARDS BETLEHEM, PASS BETLEHEM, LANDRY& KROONSTAD AND STRAIGHT TO THE TAXI RANK IN ORKNEY AND USE THE SAME ROUTE ON RETURN.				
12.4	2100HE6100IN10	150055 - HARDING TO RUSTENBURG			
	LIVINGSTONE S N2 JOIN R56, PA N1 NORTH GOIN	SS UMZIMKULU, IXOPO, RICHMOND, PIETERMARITZBUF	STREET IN	UPON REACHING THE INTERSECTION TURN LEFT INTO TERSECTION, TURN RIGHT INTO HAWKINS STREET LEADING N2 AT ID PASS), JOIN N3 TO JOHANNESBURG PROCEED UNTIL YOU JOIN EED UNTIL JOINING R511 PROCEED TO N4 TO RUSTENBURG TAXI	
12.5	22026D11008Z10	0052026 - HARDING TO JOHANNESBURG			
	AND JOIN ALEXA VILLIERS, HEIDE	ANDRA ROAD INTO COMMERCIAL STREET IN PIETERMA ELBERG, BOKSBURG, SPRUIT, ALBERTON AND JOINING	RITZBURG, J M2 TO RISSI	O N2, JOIN R56, PASS UMZIMKHULU, RICHMOND, THORNVILLE, OIN N3 AND PASS HOWICK, MOOI RIVER, HARRISMITH, WARDEN, K STREET AND TURN RIGHT INTO DE VILLIERS IN JOHANNESBURG RG. OFFLOAD, LOAD AND RETURN ALONG THE FORWARD ROUTE	
12.6	22026D21004R10	0052004 - HARDING TAXI RANK TO DURBAN.			
	APPROVED TAXI RANK IN HARDING, TURN LEFT TO FIELD STREET UPON REACHING THE INTERSECTION, TURN LEFT INTO LIVINGSTONE STREET UNTIL APPROACHING LIVINGSTONE / HAWKINS STREET INTERSECTION, TURN RIGHT INTO HAWKINS STREET LEADING TO N2. PROCEED ALONG N2 AND TURN TO THE RIGHT (EAST) PROCEED AND TURN LEFT INTO JOYNER ROAD, TURN LEFT INTO PROSPECTON ROAD, TURN RIGHT TO WIL ROAD, TURN NIGHT TO OLD MAIN ROAD (TE HUIS), TURN RIGHT TO MOBENI ROAD JOIN HIMALAYAS ROAD (PENDLEBURY ROAD), TO RANK 59A (OFFLOAD & LOAD), (SWINTON ROAD), PROCEED TO N2 UNTIL YOU JOIN SMITH STREET, WARWICK AVENUE, OLD DUTCH ROAD, CENTENARY UNTIL YOU JOIN SMITH STREET, WARWICK AVENUE, OLD DUTCH ROAD, CENTENARY UNTIL YOU REACH RANK B. OFFLOAD, LOAD AND RETURN ALONG THE FORWARD ROUTE IN REVERSE.				
12.7	22026D22024E10	0052009 - HARDING TAXI RANK TO KOKSTAD.			
	STREET UNTIL Y PROCEED ALON	OU APPROACH THE LIVINGSTONE / HAWKINS STREET	INTERSECTI	EACHING THE INTERSECTION, TURN LEFT INTO LIVINGSTONE ON TURN RIGHT INTO HAWKINS STREET LEADING TO N2. IVED TAXI RANK IN KOKSTAD TAXI RANK OFFLOAD, LOAD AND	
12.8	22026D22026D00	0052007 - HARDING TAXI RANK TO IZINGOLWENI.			
	STREET UNTIL Y PROCEED ALON	OU APPROACH THE LIVINGSTONE / HAWKINS STREET	INTERSECTI YOU TURN	EACHING THE INTERSECTION YOU TURN LEFT INTO LIVINGSTONE DN; TURN RIGHT INTO HAWKINS STREET LEADING TO N2. TO THE RIGHT INTO APPROVED TAXI RANK IN IZINGOLWENI.	
12.9	22026D22026D00	0052010 - HARDING TAXI RANK TO EGUGWINI.			
	STREET UNTIL A	APPROACHING THE LIVINGSTONE / HAWKINS STREET IN	ITERSECTIO	CHING THE INTERSECTION, TURN LEFT INTO LIVINGSTONE N; TURN RIGHT INTO HAWKINS STREET LEADING TO N2. E LEFT TO UMZIMKULU ROAD AND PROCEED INTO APPROVED TE IN REVERSE.	
12.10	22026D22026D00	0052011 - HARDING TO KWA-JALI			
	STREET UNTIL A PROCEED ALON	APPROACHING THE LIVINGSTONE / HAWKINS STREET IN	ITERSECTIO	CHING THE INTERSECTION, TURN LEFT INTO LIVINGSTONE N; AND TURN RIGHT INTO HAWKINS STREET LEADING TO N2. FFT (WEZA ROAD), PROCEED AGAIN INTO APPROVED TAXI RANK I REVERSE.	

		<b>transport</b> Department: Transport Province of KwaZulu-Nata	I	GAZETTE LGKZNG47-2023-FEB REGION: ALL
12.11	FROM APPROVE STREET UNTIL A ALONG N2 AND	0052012 - HARDING TO EKHWEZI ED TAXI RANK IN HARDING TURN LEFT APPROACHING THE LIVINGSTONE / HA	TO FIELD STREET UPON REACHING THE INT	ERSECTION, YOU TURN LEFT INTO LIVINGSTONE INTO HAWKINS STREET LEADING TO N2. PROCEED AD). OFFLOAD, LOAD AND RETURN ALONG THE
12.12	FROM APPROVE	YOU APPROACH THE LIVINGSTONE / H IG N2 AND TURN LEFT (WEZA ROAD) II	TO FIELD STREET UPON REACHING THE INTE IAWKINS STREET INTERSECTION; TURN RIGH	
12.13	FROM APPROVE	APPROACHING THE LIVINGSTONE / HA TURN RIGHT (EAST), PROCEED INTO /	TO FIELD STREET UPON REACHING THE INTE WKINS STREET INTERSECTION, TURN RIGHT	ERSECTION TURN LEFT INTO LIVINGSTONE INTO HAWKINS STREET LEADING TO N2. PROCEED OAD, LOAD AND RETURN ALONG THE FORWARD
12.14	FROM APPROVE	APPROACHING LIVINGSTONE / HAWKIN TURN RIGHT (EAST), PROCEED INTO /		ERSECTION, TURN LEFT INTO LIVINGSTONE ) HAWKINS STREET LEADING TO N2. PROCEED AD, LOAD AND RETURN ALONG THE FORWARD
12.15	FROM APPROVE STREET UNTIL	YOU APPROACH THE LIVINGSTONE / H		
12.16	FROM APPROVE STREET UNTIL A ALONG N2 AND	APPROACHING THE LIVINGSTONE/HAV	YOU JOIN R56 (MANUBER) AND TURN RIGHT A	NTO HAWKINS STREET LEADING TO N2. PROCEED
12.17	22026D22026D20052018 - HARDING TO NGUNJINI FROM APPROVED TAXI RANK IN HARDING TURN LEFT TO FIELD STREET UPON REACHING THE INTERSECTION, YOU TURN LEFT INTO LIVINGSTONE STREET UNTIL YOU APPROACH THE LIVINGSTONE / HAWKINS STREET INTERSECTION; TURN RIGHT INTO HAWKINS STREET LEADING TO N2. PROCEED ALONG N2 AND TURN LEFT AND PROCEED UNTIL YOU TURN TO THE RIGHT AT SINGISI ROAD AND PROCEED INTO APPROVED TAXI RANK IN NGUNGINI. OFFLOAD, LOAD AND RETURN ALONG THE FORWARD ROUTE IN REVERSE.			
12.18	FROM APPROVE UNTIL APPROAC STREET TURN	CHING THE LIVINGSTONE / HAWKINS S LEFT AND PROCEED ALONG BIZANA R	TO FIELD STREET UPON REACHING THE INTE STREET INTERSECTION, TURN RIGHT INTO HA IOAD UNTIL YOU TURN TO THE LEFT TO KWA- ALONG THE FORWARD ROUTE IN REVERSE.	ERSECTION, LEFT INTO LIVINGSTONE STREET WKINS STREET LEADING TO N2. AT HAWKINS GQIGQA ROAD P327 AND PROCEED INTO
12.19	FROM APPROVE LEFT INTO LIVIN ROAD UNTIL YC	IGSTONE STREET UNTIL YOU APPROA	ACH THE LIVINGSTONE / HAWKINS STREET YO	ONE / FIELD STREET INTERSECTION, YOU TURN OU TURN TO THE LEFT AND PROCEED WITH BIZANA XI RANK. OFFLOAD, LOAD AND RETURN ALONG
12.20	FROM APPROVE OFFLOAD, LOAD	) AND RETURN ALONG THE FORWARD	ALONG HAWKINS STREET INTO N2, JOIN R56 1 9 ROUTE IN REVERSE.	TO APPROVED TAXI RANK UMZIMKHULU.
12.21	FROM APPROVE	PROVED TAXI RANK IN BIZANA IN THE	ONG HAWKINS STREET INTO N2, PROCEED UN EASTERN CAPE. OFFLOAD, LOAD AND RETUI	NTIL YOU JOIN GUNDRIFT/BIZANA, AND TURN LEFT RN ALONG THE FORWARD ROUTE FORWARD
12.22	THEN TURN LEF OFFLOAD, LOAD	T INTO N2 TOWARDS UMTATA, TURN AND RETURN ALONG THE FORWARD	LEFT INTO R61 (PHAKADE) PROCEED INTO AP DROUTE IN REVERSE.	
12.23	HARDING. 22026D22026D0 AND TURN LEFT FLAGSTAFF (DF	0052025 - FROM APPROVED TAXI RAN TOWARDS UMTATA AND TURN LEFT OP OFF), PROCEED ALONG R61 TO LU	K IN HARDING PROCEED ALONG HAWKINS ST INTO R61 (PHAKADE) PROCEDD AND TURN RII JSIKISIKI TAXI RANK. OFFLOAD, LOAD AND RE	DAD AT THE NOMLACU TURN OFF PROCEED TO REET INTO N2, PROCEED AND PASS KOKSTAD GHT AT MAGUSHENI AND PROCEED TO TURN ALONG THE FORWARD ROUTE IN REVERSE. DAD AT THE NOMLACU TURN OFF AND PROCEED
12.24	UPON LEAVING UNTIL APPROAC ALONG N2, TUR	CHING THE LIVINGSTONE / HAWKINS S	FIELD STREET UPON REACHING THE INTERSE	ECTION, TURN LEFT INTO LIVINGSTONE STREET O HAWKINS STREET LEADING TO N2. PROCEED ONE. OFFLOAD, LOAD AND RETURN ALONG THE

		<b>transport</b> Department: Transport Province of KwaZulu-Natal	GAZETTE LGKZNG47-2023-FEB REGION: ALL
12.25	2.25 22026022068T10052008 - HARDING TAXI RANK TO PIETERMARITZBURG. FROM HARDING TAXI RANK, TURN LEFT TO FIELD STREET, UPON REACHING THE INTERSECTION, TURN LEFT INTO LIVINGSTONE STREET UNTIL APPROACHING THE LIVINGSTONE / HAWKINS STREET INTERSECTION AND TURN RIGHT INTO HAWKINS STREET LEADING TO N2. AT N2, TURN TO THE LEFT (WEST) PROCEED UNTIL TURNING RIGHT TO R56. PROCEED ALONG R56 AND PASS UMZIMKULU, IXOPO, RICHMOND, AND AT PIETERMARITZBURG EITHER TURN LEFT INTO COLLEGE ROAD OR TURN LEFT INTO COMMERCIAL ROAD UNTIL JOINING LONGMARKET STREET INTO APPROVED TAXI RANK IN PIETERMARITZBURG. OFFLOAD, LOAD AND RETURN ALONG THE FORWARD ROUTE IN REVERSE. ONLY DROP OFF AT MZIMKHULU, IXOPO AND RICHMOND.		
12.26	FROM APPROVE	ANDRA ROAD INTO COMMERCIAL STREE ILEHEM, SENEKAL, WINBURG, JOIN R73	DNG HAWKINS STREET INTO N2, JOIN R56, PASS UMZIMKHULU, RICHMOND, THORNVILLE, T IN PIETERMARITZBURG, JOIN N3 AND PASS HOWICK, MOOI RIVER, HARRISMITH, JOIN N5 FO VIRGINIA INTO WELKOM TAXI RANK. OFFLOAD, LOAD AND RETURN ALONG THE FORWARD

		transport		GAZETTE		
2		Department:		LGKZNG47-2023-FEB		
		Transport		REGION: ALL		
	AND AND	Province of KwaZulu-Natal		REGION. ALL		
1)	Application Nur	nber: APP0151116	2)	Gazette Number: LGKZNG47-2023-FEB		
3)	Applicant: NS E ID NO. 7002080		4)	Applicant Address: P.O BOX 370		
	Association: TH	IUTHUKANI TAXI ASSOCIATION (HARDING)		HARDING 4680		
5)	Existing Licenc ID NO. NOT APP	e Holder: NOT APPLICABLE PLICABLE	6)	Existing Licence Holder Address: NOT APPLICABLE		
7)	Type of applica	tion: NEW OPERATING LICENCE	8)	Operating Licence Number: NOTAVAILABLE		
9)	Vehicle Type: N	IINIBUS	10)	1 X 15 (SEATED) + 0 (STANDING)		
11)	Region: UGU-O	GWINI				
12.1	2100HE32019O1	0150038 - HARDING TO MATATIELE				
	FROM AN APPROVED TAXI RANK IN HARDING EXIT AND TURN LEFT TO FIELD STREET, UPON REACHING THE INTERSECTION TURN LEFT INTO LIVINGSTONE STREET UNTIL YOU APPROACH LIVINGSTONE HAWKINS STREET INTERSECTION, TURN RIGHT INTO HAWKINS STREET LEADING TO N2, AT N2 TURN TO LEFT (WEST), PROCEED VIA KOKSTAD (OFF LOAD), CEDARVILLE (OFF – LOAD ) PROCEED UNTIL YOU REACH MATATIELE TAXI RANK AND USE THE SAME ROUTE ON RETURN.					
12.2	2100HE61002P1	0150056 - HARDING TO CARLETONVILLE (NW)				
	LIVINGSTONE S AT N2 JOIN R56	TREET UNTIL YOU APPROACH LIVINGSTONE /HAWKIN	S STREET INT , WARDEN VIL	UPON REACHING THE INTERSECTION TURN LEFT INTO ERSECTION, TURN RIGHT INTO HAWKINS STREET LEADING TO N2 LERS, VEREENINING (DROP & PASS), JOIN M2 TO CARTONVILLE E THE SAME ROUTE.		
12.3	2100HE6100G71	0150059 - HARDING TO ORKNEY				
	FROM APPROVED TAXI RANK IN HARDING EXIT AND TURN LEFT TO FIELD STREET, UPON REACHING THE INTERSECTION TURN LEFT INTO LIVINGSTONE STREET UNTIL YOU APPROACH LIVINGSTONE / HAWKINS STREET INTERSECTION, TURN RIGHT INTO HAWKINS STREET LEADING TO N2, AT N2 JOIN R56 PASS UMZIMKULU, IXOPO, RICHMOND, PIETERMARITZBURG (DROP AND PASS), JOIN THE N3 PASS HOWICK, MOOI RIVER, HARRISMITH, TURN TOWARDS BETLEHEM, PASS BETLEHEM, LANDRY& KROONSTAD AND STRAIGHT TO THE TAXI RANK IN ORKNEY AND USE THE SAME ROUTE ON RETURN.					
12.4	2100HE6100IN1	0150055 - HARDING TO RUSTENBURG				
	LIVINGSTONE S N2 JOIN R56, PA N1 NORTH GOIN	TREET UNTIL YOU APPROACH LIVINGSTONE / HAWKIN ASS UMZIMKULU, IXOPO, RICHMOND, PIETERMARITZBU	IS STREET IN JRG (DROP A	UPON REACHING THE INTERSECTION TURN LEFT INTO TERSECTION, TURN RIGHT INTO HAWKINS STREET LEADING N2 AT ND PASS), JOIN N3 TO JOHANNESBURG PROCEED UNTIL YOU JOIN EED UNTIL JOINING R511 PROCEED TO N4 TO RUSTENBURG TAXI		
12.5	22026D11008Z1	0052026 - HARDING TO JOHANNESBURG				
	AND JOIN ALEX VILLIERS, HEIDI	ANDRA ROAD INTO COMMERCIAL STREET IN PIETERM ELBERG, BOKSBURG, SPRUIT, ALBERTON AND JOINING	ARITZBURG, M2 TO RISS	O N2, JOIN R56, PASS UMZIMKHULU, RICHMOND, THORNVILLE, IOIN N3 AND PASS HOWICK, MOOI RIVER, HARRISMITH, WARDEN, K STREET AND TURN RIGHT INTO DE VILLIERS IN JOHANNESBURG IRG. OFFLOAD, LOAD AND RETURN ALONG THE FORWARD ROUTE		
12.6	22026D21004R1	0052004 - HARDING TAXI RANK TO DURBAN.				
	UNTIL APPROAG AND TURN TO T ROAD, TURN RI (OFFLOAD & LO YOU JOIN SMIT	CHING LIVINGSTONE / HAWKINS STREET INTERSECTION HE RIGHT (EAST) PROCEED AND TURN LEFT INTO JOY GHT TO OLD MAIN ROAD (TE HUIS), TURN RIGHT TO MA AD), (SWINTON ROAD), PROCEED TO N2 UNTIL YOU JO	on, turn rigi (ner road, t obeni road Din smith st	G THE INTERSECTION, TURN LEFT INTO LIVINGSTONE STREET TT INTO HAWKINS STREET LEADING TO N2. PROCEED ALONG N2 URN LEFT INTO PROSPECTON ROAD, TURN RIGHT TO WILCOX JOIN HIMALAYAS ROAD (PENDLEBURY ROAD), TO RANK 59A REET, WARWICK AVENUE, OLD DUTCH ROAD, CENTENARY UNTIL IL YOU REACH RANK B. OFFLOAD, LOAD AND RETURN ALONG THE		
12.7	22026D22024E1	0052009 - HARDING TAXI RANK TO KOKSTAD.				
	STREET UNTIL	YOU APPROACH THE LIVINGSTONE / HAWKINS STREET	INTERSECT	EACHING THE INTERSECTION, TURN LEFT INTO LIVINGSTONE ON TURN RIGHT INTO HAWKINS STREET LEADING TO N2. INTERNATION IN KOKSTAD TAXI RANK OFFLOAD, LOAD AND		
12.8	22026D22026D0	0052007 - HARDING TAXI RANK TO IZINGOLWENI.				
	STREET UNTIL	YOU APPROACH THE LIVINGSTONE / HAWKINS STREET	T INTERSECT	EACHING THE INTERSECTION YOU TURN LEFT INTO LIVINGSTONE ON; TURN RIGHT INTO HAWKINS STREET LEADING TO N2. TO THE RIGHT INTO APPROVED TAXI RANK IN IZINGOLWENI.		
12.9	22026D22026D0	0052010 - HARDING TAXI RANK TO EGUGWINI.				
	STREET UNTIL	APPROACHING THE LIVINGSTONE / HAWKINS STREET	INTERSECTIC TURN TO TH	CHING THE INTERSECTION, TURN LEFT INTO LIVINGSTONE N; TURN RIGHT INTO HAWKINS STREET LEADING TO N2. E LEFT TO UMZIMKULU ROAD AND PROCEED INTO APPROVED TE IN REVERSE.		
12.10	22026D22026D0	0052011 - HARDING TO KWA-JALI				
	STREET UNTIL	APPROACHING THE LIVINGSTONE / HAWKINS STREET	INTERSECTIC	CHING THE INTERSECTION, TURN LEFT INTO LIVINGSTONE N; AND TURN RIGHT INTO HAWKINS STREET LEADING TO N2. EFT (WEZA ROAD), PROCEED AGAIN INTO APPROVED TAXI RANK N REVERSE.		

Constraints     Constraints     Constraints     Constraints     Constraints     Constraints     Constraints     Constraints     Constraints     Constraints     Constraints     Constraints     Constraints     Constraints     Constraints     Constraints     Constraints     Constraints     Constraints     Constraints     Constraints     Constraints     Constraints     Constraints     Constraints     Constraints     Constraints     Constraints     Constraints     Constraints     Constraints     Constraints     Constraints     Constraints     Constraints     Constraints     Constraints     Constraints     Constraints     Constraints     Constraints     Constraints     Constraints     Constraints     Constraints     Constraints     Constraints     Constraints     Constraints     Constraints     Constraints     Constraints     Constraints     Constraints     Constraints     Constraints     Constraints     Constraints     Constraints     Constraints     Constraints     Constraints     Constraints     Constraints     Constraints     Constraints     Constraints     Constraints     Constraints     Constraints     Constraints     Constraints     Constraints     Constraints     Constraints     Constraints     Constraints     Constraints     Constraints     Constraints     Constraints     Constraints     Constraints     Constraints     Constraints     Constraints     Constraints     Constraints     Constraints     Constraints     Constraints     Constraints     Constraints     Constraints     Constraints     Constraints     Constraints     Constraints     Constraints     Constraints     Constraints     Constraints     Constraints     Constraints     Constraints     Constraints     Constraints     Constraints     Constraints     Constraints     Constraints     Constraints     Constraints     Constraints     Constraints     Constraints     Constraints     Constraints     Constraints     Constraints     Constraints     Constraints     Constraints     Constraints     Constraints     Constraints     Constraints     Constrain		<u> </u>	transport		0 A 7 F T F
Tamsport     Transport	Me		transport		GAZETTE
<ul> <li>Province of KwaZulu-Natal</li> <li>Province of KwaZulu-Natal</li> <li>Province of KwaZulu-Natal</li> <li>Province of KwaZulu-Natal</li> <li>Province of KwaZulu-Natal</li> <li>Province of KwaZulu-Natal</li> <li>Province of KwaZulu-Natal</li> <li>Province of KwaZulu-Natal</li> <li>Province of KwaZulu-Natal</li> <li>Province of KwaZulu-Natal</li> <li>Province of KwaZulu-Natal</li> <li>Province of KwaZulu-Natal</li> <li>Province of KwaZulu-Natal</li> <li>Province of KwaZulu-Natal</li> <li>Province of KwaZulu-Natal</li> <li>Province of KwaZulu-Natal</li> <li>Province of KwaZulu-Natal</li> <li>Province of KwaZulu-Natal</li> <li>Province of KwaZulu-Natal</li> <li>Province of KwaZulu-Natal</li> <li>Province of KwaZulu-Natal</li> <li>Province of KwaZulu-Natal</li> <li>Province of KwaZulu-Natal</li> <li>Province of KwaZulu-Natal</li> <li>Province of KwaZulu-Natal</li> <li>Province of KwaZulu-Natal</li> <li>Province of KwaZulu-Natal</li> <li>Province of KwaZulu-Natal</li> <li>Province of KwaZulu-Natal</li> <li>Province of KwaZulu-Natal</li> <li>Province of KwaZulu-Natal</li> <li>Province of KwaZulu-Natal</li> <li>Province of KwaZulu-Natal</li> <li>Province of KwaZulu-Natal</li> <li>Province of KwaZulu-Natal</li> <li>Province of KwaZulu-Natal</li> <li>Province of KwaZulu-Natal</li> <li>Province of KwaZulu-Natal</li> <li>Province of KwaZulu-Natal</li> <li>Province of KwaZulu-Natal</li> <li>Province of KwaZulu-Natal</li> <li>Province of KwaZulu-Natal</li> <li>Province of KwaZulu-Natal</li> <li>Province of KwaZulu-Natal</li> <li>Province of KwaZulu-Natal</li> <li>Province of KwaZulu-Natal</li> <li>Province of KwaZulu-Natal</li> <li>Province of KwaZulu-Natal</li> <li>Province of KwaZulu-Natal</li> <li>Province of KwaZulu-Natal</li> <li>Province of KwaZulu-Natal</li> <li>Province of KwaZulu-Natal</li> <li>Provi</li></ul>	Sh				LGKZNG47-2023-FEB
<ul> <li>FROM APPROVED TAXI RANK IN HADRING TURN LEFT TO FIELD STREET UPON REACHING THE INTERSECTION. YOU TURN LEFT INTO LIVINGST</li> <li>TERET UNTL APPROACHING THE LIVINGSTONE / HAWKING STREET INTERSECTION. YURN RISK INTO AVAINANG STREET LEADING TO AZ PROVED TAXI RANK IN KIWIEZ (MEZA ROAD). CIAD AND RETURN ALONG TO AZ PROVED TAXI RANK IN KIWIEZ (MEZA ROAD). CIAD AND RETURN ALONG TO BE AND AND RETURN ALONG THE INTERSECTION. YURN RISK INTO AVAINANG STREET INTERSECTION. YURN RISK INTO AVAINANG STREET INTERSECTION. YURN RISK INTO AVAINANG STREET INTERSECTION. YURN RISK INTO AVAINANG STREET INTERSECTION. YURN RISK INTO AVAINANG YURN LEFT INTO LIVINGSTONE PROCEED ALONG AS AND TURN LEFT (WEZA ROAD) INTO APPROVED TAXI RANK IN SAWMILL OFFLOAD, LOAD AND RETURN ALONG THE FORM PROCEED ALONG AS AND TURN LEFT (WEZA ROAD) INTO APPROVED TAXI RANK IN SAWMULL OFFLOAD, LOAD AND RETURN ALONG THE FORM PROCEED ALONG AS AND TURN RILET (WEZA ROAD) INTO APPROVED TAXI RANK IN KAWABOTHO.</li> <li>FROM APPROVED TAXI RANK IN HARDING TURN. LEFT (NEED STREET UPON REACHING THE INTERSECTION. YURN RIGHT INTO LIVINGSTONE FORM AND YARAY AND YARA RISK IN KAWABOTHO.</li> <li>TREET UNTLA APPROACHING THE LIVINGSTONE / HAWKING STREET INTERSECTION. YURN RIGHT INTO HAWKING STREET LEADING TO XE PROVE TAXI RANK IN KAWABOTHO. OFFLOAD, LOAD AND RETURN ALONG THE FORM ADUTE IN REVERSE.</li> <li>ALONG RU AND TURN RIGHT (EAST), PROCEED INTO APPROVED TAXI RANK IN KAWABOTHO. OFFLOAD, LOAD AND RETURN ALONG THE FORM ADUTE IN REVERSE.</li> <li>ALONG RU AND YARAY RIGHT (LANK), NATONYA RISK IN HAVYANG STREET INTERSECTION. YURN RIGHT INTO ANKING STREET INTERSECTION. YURN RIGHT RITO ANKING STREET INTERSECTION. YURN RIGHT RITO AND RETURN ALONG THE FORMATO AYUANG STREET INTERSECTION. YURN RIGHT RITO ANKING STREET INTERSECTION. YUR</li></ul>	K	State State		I	REGION: ALL
<ul> <li>FROM APPROVED TAXI PANK IN HARDING TURIN LEFT TO FIELD STREET UPON REACHING THE INTERSECTION, TURIN LEFT INTO LUVINGSTONE PROCEED ALLONG VIEW PROVIDENT INTO VIEW AND ADDRESS IN WARKE STREET INTERSECTION, TURIN REPT TURO LAWARKE STREET LEADING TO PROVIDE IN REVERSE.</li> <li>12.13 20280220280000052014 - HARDING TAXI RANK TO KWA MBOTHO.</li> <li>12.14 202802022020000052015 - HARDING TAXI RANK TO KWA MBOTHO.</li> <li>12.14 202802022020000052015 - HARDING TAXI RANK TO KWA MBOTHO.</li> <li>12.14 20280202202000052015 - HARDING TAXI RANK TO KWA MBOTHO.</li> <li>12.14 20280202202000052015 - HARDING TAXI RANK TO KWA MBOTHO.</li> <li>12.14 2028020202000052015 - HARDING TO SANTOMBE</li> <li>12.14 2028020202000052015 - HARDING TURIN LEFT TO FIELD STREET INFORMATION, TURIN RICHT INTO HAWKINS STREET LEADING TO XE PROVE ALLONG NA ADD TURN RIGHT EAST), PROCEED INTO APPROVED TAXI RANK IN KWAMBOTHO. OFFLOAD, LOAD AND RETURN ALONG THE FORM ACUTE IN REVERSE.</li> <li>12.14 20280200052015 - HARDING TAXI RANK TO NUSUKA</li> <li>12.15 20280200052015 - HARDING TAXI RANK TO NUSUKA</li> <li>12.16 20280200052015 - HARDING TAXI RANK TO NUSUKA</li> <li>12.17 20280200052015 - HARDING TAXI RANK TO NUSUKA</li> <li>12.18 20280200520052015 - HARDING TAXI RANK TO NUSUKA</li> <li>12.19 20280200520052015 - HARDING TAXI RANK TO NUSUKA</li> <li>12.10 20280200520052015 - HARDING TAXI RANK TO NUSUKA</li> <li>12.11 20280202028000052015 - HARDING TAXI RANK TO NUSUKA</li> <li>12.12 2028020282000052015 - HARDING TAXI RANK TO NUSUKA</li> <li>12.15 2028020282000052015 - HARDING TAXI RANK TO NUSUKA</li> <li>12.16 202802028200052015 - HARDING TAXI RANK TO NUSUKA</li> <li>12.17 2028020282000052015 - HARDING TO RETURE TO FIELD STREET INFORMATION TURIN LEFT INTO LUVINGSTONE STREET UNTL APPROVED TAXI RANK IN HARDING TURIN LEFT TO FIELD STREET INFORMATION TURIN HIGHT TING HAWKING STREET LEADING TO NE. PROCEED LONG NA ADD TURN RIGHT (EAST), PROCEED LIVIN ALONG THE FORMARD TURIN</li></ul>	12.11	FROM APPROVE STREET UNTIL A ALONG N2 AND	ED TAXI RANK IN HARDING TURN LEFT APPROACHING THE LIVINGSTONE / HA TURN LEFT (WEST) PROCEEDS INTO	WKINS STREET INTERSECTION; TURN RIGHT IN	TO HAWKINS STREET LEADING TO N2. PROCEED
<ul> <li>STREET UNTIL YOU APPROACH THE LININGSTORE / HAWKINS STREET INTERSECTION. TURN NICHT INTO HAWKINS STREET LEADING TO N2. PROVED ALONG YAE MOT TURN LEFT MECHANOL OPPLOAD, LOAD AND RETURN ALONG THE FORM POUT IN REVERSE.</li> <li>12.13 202802000032014 - HARDING TAXI RANK TO KWA MBOTHO.</li> <li>12.14 202802000032014 - HARDING TAXI RANK IN KARDING TURN LEFT TO FIELD STREET UPON REACHING THE INTERSECTION TURN LEFT INTO LIVINGSTONE FAMINIS STREET LEADING TO TO THE INTERSECTION. TURN RIGHT INTO HAWKINS STREET LEADING TO N2. PROVED TAXI RANK IN HARDING TURN LEFT TO FIELD STREET UPON REACHING THE INTERSECTION. TURN RIGHT INTO HAWKINS STREET LEADING TO N2. PROVED TAXI RANK IN ARDING TURN LEFT TO FIELD STREET UPON REACHING THE INTERSECTION. TURN RIGHT INTO HAWKINS STREET LEADING TO N2. PROVED TAXI RANK IN ARDING TURN LEFT TO FIELD STREET UPON REACHING THE INTERSECTION. TURN LEFT INTO LIVINGSTONE FAMINIS TIREL FT TO FIELD STREET UPON REACHING THE INTERSECTION. TURN LEFT INTO LIVINGSTONE FAMINIS TO N2. PROVED TAXI RANK IN ARDING TURN LEFT TO FIELD STREET UPON REACHING THE INTERSECTION. TURN LEFT INTO LIVINGSTONE FAMINIS STREET LEADING TO N2. PROVED TAXI RANK IN HARDING TURN LEFT TO FIELD STREET UPON REACHING THE INTERSECTION. TURN LEFT INTO LIVINGSTONE FAMINKINS STREET LEADING TO N2. PROVED TAXI RANK IN HARDING TURN LEFT TO FIELD STREET UPON REACHING THE INTERSECTION. YOU TURN LEFT INTO LIVINGSTONE FAMINKINS STREET LEADING TO N2. PROVED TAXI RANK IN HARDING TURN LEFT TO FIELD STREET UPON REACHING THE INTERSECTION. YOU TURN LEFT INTO LIVINGSTONE FAMINKINS STREET LEADING TO N2. PROVED TAXI RANK IN HARDING TURN LEFT TO FIELD STREET UPON REACHING THE INTERSECTION. YOU TURN LEFT INTO LIVINGSTONE FAMINKINS STREET LEADING TO N2. PROVED TAXI RANK IN HARDING TURN LEFT TO FIELD STREET UPON REACHING THE INTERSECTION. YOU TURN LEFT INTO LIVINGSTONE FAMINGS STREET LEADING TO N2. PROVED TAXI RANK IN HARDING TURN LEFT TO FIELD STREET UPON REACHING THE INTERSECTION. TURN RIGHT INTO HAWKINS STREET LEADING TO N2. PROVED TA</li></ul>	12.12	22026D22026D00	0052013 - HARDING TAXI RANK TO WE	ZA SAWMILL.	
<ul> <li>FROM APPROVED TAXI RANK IN HARDING TURN LEFT TO FIELD STREET UPON REACHING THE INTERSECTION TURN LEFT INTO LIVINGSTONE</li> <li>STREET UNTI, APPROVED TAXI RANK IN HARDING THE LIVINGSTONE / HAWKINS STREET INTERSECTION. TURN ING/HAWKINS STREET LEADING TO &amp; ZPAN</li> <li>12.14 20260202020000052015 - HARDING TO SANTOMBE</li> <li>FROM APPROVED TAXI RANK IN HARDING TURN LEFT TO FIELD STREET UPON REACHING THE INTERSECTION, TURN LEFT INTO LIVINGSTONE</li> <li>ALONG M APPROVED TAXI RANK IN HARDING TURN LEFT TO FIELD STREET UPON REACHING THE INTERSECTION, TURN LEFT INTO LIVINGSTONE</li> <li>ALONG M APPROVED TAXI RANK IN HARDING TURN LEFT TO FIELD STREET UPON REACHING THE INTERSECTION, TURN LEFT INTO LIVINGSTONE</li> <li>ALONG M APPROVED TAXI RANK IN HARDING TURN LEFT TO FIELD STREET UPON REACHING THE INTERSECTION, TURN LEFT INTO LIVINGSTONE</li> <li>ALONG M APPROVED TAXI RANK IN HARDING TURN LEFT TO FIELD STREET UPON REACHING THE INTERSECTION, YOU TURN LEFT INTO LIVINGSTONE</li> <li>FROM APPROVED TAXI RANK IN HARDING TURN LEFT TO FIELD STREET UPON REACHING THE INTERSECTION, YOU TURN LEFT INTO LIVINGSTONE</li> <li>FROM APPROVED TAXI RANK IN HARDING TURN LEFT TO FIELD STREET UPON REACHING THE INTERSECTION, YOU TURN LEFT INTO LIVINGSTONE</li> <li>FROM APPROVED TAXI RANK IN HARDING TURN LEFT TO FIELD STREET UPON REACHING THE INTERSECTION, TURN LEFT INTO LIVINGSTONE</li> <li>FROM APPROVED TAXI RANK IN HARDING TORI LEFT TO FIELD STREET UPON REACHING THE INTERSECTION, TURN LEFT INTO LIVINGSTONE</li> <li>FROM APPROVED TAXI RANK IN HARDING TORI LETTO FIELD STREET UPON REACHING THE INTERSECTION, TURN LEFT INTO LIVINGSTONE</li> <li>FROM APPROVED TAXI RANK IN HARDING TORI LEFT TO FIELD STREET UPON REACHING THE INTERSECTION, TURN LEFT INTO LIVINGSTONE</li> <li>FROM APPROVED TAXI RANK IN HARDING TORIN LEFT TO FIELD STREET UPON REACHING THE INTERSECTION, TURN LEFT INTO LIVINGSTONE</li> <li>FROM APPROVED TAXI RANK IN HARDING TORIN LEFT TO FIELD STREET UPON REACHING</li></ul>		STREET UNTIL Y PROCEED ALON	YOU APPROACH THE LIVINGSTONE / H NG N2 AND TURN LEFT (WEZA ROAD) II	AWKINS STREET INTERSECTION; TURN RIGHT	INTO HAWKINS STREET LEADING TO N2.
<ul> <li>STREET UNTIL APPROACHING THE LIVINGSTONE / HAWKINS STREET INTERSECTION, TURN RIGHT (INTO HAWKINS STREET LEADING TO X2. PROVED TAXI RANK IN KWAMBOTHO. OFFLOAD, LOAD AND RETURN ALONG THE FORM ROUTE IN REVERSE.</li> <li>12.14 22026022020000002015 - HARDING TO SANTOMBE</li> <li>FROM APPROVED TAXI RANK IN HARDING TURN LEFT TO FIELD STREET UPON REACHING THE INTERSECTION. TURN LEFT INTO LIVINGSTONE AND ROUTE IN REVERSE.</li> <li>12.15 202602020200000052016 - HARDING TAXI RANK TO NYUSWA.</li> <li>FROM APPROVED TAXI RANK IN HARDING TURN LEFT TO FIELD STREET UPON REACHING THE INTERSECTION, YOU TURN LEFT INTO LIVINGSTONE AND REVERSE.</li> <li>12.15 202602020200000052016 - HARDING TAXI RANK TO NYUSWA.</li> <li>FROM APPROVED TAXI RANK IN HARDING TURN LEFT TO FIELD STREET UPON REACHING THE INTERSECTION, YOU TURN LEFT INTO LIVINGST STREET LUTILS YOU APPROACH THE LIVINGSTONE HAWKING STREET INTERSECTION. TURN RIGHT INTO HAWKINS STREET LEADING TO X2. PROCEED AND REACHING THE INTERSECTION. TURN RIGHT INTO HAWKINS STREET LEADING TO X2. PROCEED AND REACHING THE INTERSECTION. TURN RIGHT INTO HAWKINS STREET LEADING TO X2. PROCEED AND REACHING THE INTERSECTION. TURN RIGHT INTO HAWKINS STREET LEADING TO X2. PROCEED AND REACHING THE INTERSECTION. TURN RIGHT INTO HAWKINS STREET LEADING TO X2. PROCEED AND REACHING THE INTERSECTION. TURN RIGHT INTO HAWKINS STREET LEADING TO X2. PROCEED AND REVERSE.</li> <li>12.16 2202602000000050017 - HARDING TURN LEFT TO FIELD STREET UPON REACHING THE INTERSECTION. TURN RIGHT INTO HAWKINS STREET LEADING TO X2. RD TURN RIGHT RING PROVED TAXI RANK IN HARDING TURN LEFT TO FIELD STREET UPON REACHING THE INTERSECTION. TURN RIGHT INTO HAWKINS STREET LEADING TO X2. AND TURN RIGHT RING PROVED TAXI RANK IN RADING TURN LEFT TO FIELD STREET UPON REACHING THE INTERSECTION. TURN RIGHT INTO HAWKINS STREET LEADING TO X2. RD TURN RIGHT INTO HAWKINS STREET LEADING TO X2. RD ROUTE IN REVERSE.</li> <li>12.17 2202602020200000052017 - HARDING TURN LEFT TO FIELD STREET INTERSECTION.</li></ul>	12.13	22026D22026D00	0052014 - HARDING TAXI RANK TO KW	А МВОТНО.	
<ul> <li>FROM APPROVED TAXI RANK IN HARDING TURN LEFT TO FIELD STREET UPON REACHING THE INTERSECTION, TURN LEFT INTO LIVINGSTONE STREET LEADING TO N2. PROCEE INTO REACHING THE NTERSECTION, TURN RIGHT (EST), PROCEED INTO APPROVED TAXI RANK IN SANTOMBE. OFFLOAD, LOAD AND RETURN ALONG THE FORWAR NOUTE IN REVERSE.</li> <li>12.15 220260200500052016 - HARDING TAXI RANK TO NYUSWA.</li> <li>FROM APPROVED TAXI RANK IN HARDING TURN LEFT TO FIELD STREET UPON REACHING THE INTERSECTION, YOU TURN LEFT INTO LIVINGSTONE STREET LUNIL STOLE LUNINGSTONE HARDING TO RELEVEST.</li> <li>FROM APPROVED TAXI RANK IN HARDING TURN LEFT TO FIELD STREET UPON REACHING THE INTERSECTION, YOU TURN LEFT INTO LIVINGSTONE STREET LUNIL STOLE LUNINGSTONE HARDING TO RELEVEST.</li> <li>12.16 22026020202000052017 - HARDING TO RIETVLEI</li> <li>FROM APPROVED TAXI RANK IN HARDING TURN LEFT TO FIELD STREET UPON REACHING THE INTERSECTION, TURN RIGHT INTO HAWKINS STREET LEADING TO N2. PROCEED INTO LUVINGSTONE UNING STOREMENT INTO HAWKINS STREET LEADING TO N2. PROCEED INTO LUVINGSTONE UNINGSTONE/HARKINS STREET UNTIL APPROACHING THE LUVINGSTONE/HAWKINS STREET INTERSECTION, TURN RIGHT INTO HAWKINS STREET LEADING TO N2. PROCEED INTO LUVINGSTONE UNINGSTONE/HAWKINS STREET INTERSECTION, TURN RIGHT AND PROCEED INTO LIVINGSTONE ALONG N2. AND TURN LEFT INTO LUVINGSTONE INTERSECTION, TURN RIGHT AND PROCEED INTO APPROVED TAXI RANK IN ARDING TURN ALONG THE COMWARD ROUTE IN REVERSE.</li> <li>12.17 22026022028000052018 - HARDING TO NULLINI FE FORWARD ROUTE IN REVERSE.</li> <li>12.18 22026022028000052018 - HARDING TURN LEFT TO FIELD STREET UPON REACHING THE INTERSECTION, YOU TURN LEFT INTO LIVINGSTONE STREET LEADING TO N2. PROCEED ONTIL YOU JOIN TO THE RIGHT AT SINGSI ROAD AND PROCEED INTO APPROVED TAXI RANK IN HARDING TURN LEFT TO FIELD STREET UPON REACHING THE INTERSECTION, YOU TURN TO THE RIGHT AT SINGSI ROAD AND PROCEED INTO APPROVED TAXI RANK IN HARDING TORIN LEFT TO FIELD STREET UPON REACHING THE INTERSECTION, YOU TURN RIGHT INTO HAWKI</li></ul>		STREET UNTIL A ALONG N2 AND	APPROACHING THE LIVINGSTONE / HA TURN RIGHT (EAST), PROCEED INTO /	WKINS STREET INTERSECTION, TURN RIGHT IN	ITO HAWKINS STREET LEADING TO N2. PROCEED
<ul> <li>STREET UNTIL APPROACHING LUVINGSTONE / HAWKINS STREET INTERSECTION, TUUR NIGHT INTO HAWKINS STREET LEADING TO N2. PROCEE ALONG N2 AND TURN RIGHT (EAST), PROCEED INTO APPROVED TAXI RANK IN SANTOME. OFFLOAD, LOAD AND RETURN ALONG THE FORWAR ROUTE IN REVERSE.</li> <li>12.15 22026D22026D00052016 - HARDING TAXI RANK TO NYUSWA.</li> <li>FROM APPROVED TAXI RANK IN HARDING TURN LEFT TO FIELD STREET UPON REACHING THE INTERSECTION, YOU TURN LEFT INTO LIVINGST STREET UNTIL YOU APPROACH THE LIVINGSTONE / HAWKINS STREET INTERSECTION, TURN RIGHT INTO HAWKINS STREET LEADING TO N2. FORWARD ROUTE IN REVERSE.</li> <li>12.16 22026D22026D00052017 - HARDING TO RIETVLEI</li> <li>12.17 FROM APPROVED TAXI RANK IN HARDING TURN LEFT TO FIELD STREET UPON REACHING THE INTERSECTION, TURN LEFT INTO LIVINGSTONE STREET UNTIL APPROACHING THE LIVINGSTONEHAWKINS STREET I LEPON REACHING THE INTERSECTION, TURN LEFT INTO LIVINGSTONE STREET UNTIL APPROACHING THE LIVINGSTONEHAWKINS STREET LEPON REACHING THE INTERSECTION, TURN LEFT INTO LIVINGSTONE STREET UNTIL APPROACHING THE LIVINGSTONEHAWKINS STREET I LEPON REACHING THE INTERSECTION, TURN LEFT INTO LIVINGSTONE STREET UNTIL APPROACHING THE LIVINGSTONE THE FORWARD ROUTE IN REVERSE.</li> <li>12.17 22026D22026D00052018 - HARDING TO RUNNINI</li> <li>FROM APPROVED TAXI RANK IN HARDING TURN LEFT TO FIELD STREET IVPON REACHING THE INTERSECTION, YOU TURN LEFT INTO LIVINGST STREET UNTIL YOU APPROACH TURN LUCET IN THE FORWARD ROUTE IN REVERSE.</li> <li>12.17 22026D22026D00052018 - HARDING TO RUNNINI</li> <li>FROM APPROVED TAXI RANK IN HARDING TURN LEFT TO FIELD STREET WITENSECTION, YOU TURN LEFT INTO LIVINGST STREET UNTIL YOU APPROACHING THE LIVINGSTONE / HAWKINS STREET INTO REACHING THE INTERSECTION, YOU TURN LEFT INTO LIVINGSTONE STREET LEADING TO APPROVED TAXI RANK ON APPROVED TAXI RANK AND RUNNIN STREET INTERSECTION, TURN RIGHT INTO HAWKINS STREET LEADING TO X2. AT HAWKIN STREET TUNN LEFT AND PROCEED LONG THE FORWARD ROUTE IN REVERSE.</li> <li>12.18 22026D2</li></ul>	12.14	22026D22026D00	0052015 - HARDING TO SANTOMBE		
<ul> <li>FROM APPROVED TAXI RANK IN HARDING TURN LEFT TO FIELD STREET UPON REACHING THE INTERSECTION, YOU TURN LEFT INTO LIVINGST STREET UNTIL YOU APPROACH THE LIVINGSTONE / HAWKINS STREET INTERSECTION, TURN RIGHT INTO HAWKINS STREET LEADING TO R. PROCEED ALONG WA AND TURN RIGHT (EAST), PROCEED INTO APPROVED TAXI RANK IN NUSWA. OFFLOAD, LOAD AND RETURN ALONG THE CORWARD ROUTE IN REVERSE.</li> <li>12.16 2202022020000052017. HARDING TO RIETVLEI</li> <li>FROM APPROVED TAXI RANK IN HARDING TURN LEFT TO FIELD STREET UPON REACHING THE INTERSECTION, TURN RIGHT INTO HAWKINS STREET LEADING TO N. STREET UNTIL APPROACHING THE LIVINGSTONE/HAWKINS STREET INTERSECTION, TURN RIGHT INTO HAWKINS STREET LEADING TO N.2. PNC ALONG NZ AND TURN LEFT (NEZA) PROCEED UNTIL YOU JOIN REG (MANUBER) AND TURN RIGHT INTO HAWKINS STREET LEADING TO N.2. PNC ALONG NZ AND TURN LEFT (NEZA) PROCEED UNTIL YOU JOIN REG (MANUBER) AND TURN RIGHT INTO HAWKINS STREET LEADING TO N.2. PNC ALONG NZ AND TURN LEFT (NEZA) PROCEED UNTIL YOU JOIN TO REG (MANUBER) AND TURN RIGHT INTO HAWKINS STREET LEADING TO N.2. PROCEED ALONG 2018 - HARDING TO NGUNINI FROM APPROVED TAXI RANK IN HARDING TURN LEFT TO FIELD STREET UPON REACHING THE INTERSECTION, YOU TURN LEFT INTO LIVINGST STREET UNTIL YOU APPROACH THE LIVINOSTONE / HAWKINS STREET INTERSECTION, TURN RIGHT INTO HAWKINS STREET LEADING TO N.2. PROCEED ALONG 2018 - HARDING TO KWA-QOIGGA</li> <li>FROM APPROVED TAXI RANK IN HARDING TURN LEFT TO FIELD STREET UPON REACHING THE INTERSECTION, LEFT INTO LIVINGSTONE / HAWKINS STREET LEADING TONZ / HAWKINS STREET TON REGACHING THE INTERSECTION, LEFT INTO LIVINGSTONE / HAWKINS STREET TURN LEFT AND PROCEED ALONG BUZANA ROAD UNTIL YOU JURN TO THE LEFT TO KWA-GOIGGA ROAD P327 AND PROCEED INTO APPROVED TAXI RANK. OFFLOAD, LOAD AND RETURN ALONG THE FORWARD ROUTE IN REVERSE.</li> <li>12.19 22020202000005202 - HARDING TO KWAMACHI</li> <li>220202020200005202 - HARDING TO KWAMACHI</li> <li>220202020200005202 - HARDING TO MARDARD THERE UPON REACHING THE LIVIN</li></ul>		STREET UNTIL A ALONG N2 AND	APPROACHING LIVINGSTONE / HAWKIN TURN RIGHT (EAST), PROCEED INTO /	NS STREET INTERSECTION, TURN RIGHT INTO H	HAWKINS STREET LEADING TO N2. PROCEED
<ul> <li>STREET UNTL YOU APPROACH THE LIVINGSTONE / HAWKINS STREET INTERSECTION; TURN RIGHT INTO HAWKINS STREET LEADING TO N.2.</li> <li>PROCEED ALONG NEX AND TURN RIGHT (EAST), PROCEED INTO APPROVED TAXI RANK IN NYUSWA. OFFLOAD, LOAD AND RETURN ALONG THE FORWARD ROUTE IN REVERSE.</li> <li>12.16 2202602005000052017 - HARDING TO RIETVLEI</li> <li>FROM APPROVED TAXI RANK IN HARDING TURN LEFT TO FIELD STREET UPON REACHING THE INTERSECTION, TURN LEFT INTO LIVINGSTONE STREET INTERSECTION; TURN RIGHT INTO HAWKINS STREET LEADING TO N.2. PROVED TAXI RANK IN HARDING TURN LEFT TO FIELD STREET INTERSECTION; TURN RIGHT INTO HAWKINS STREET LEADING TO N.2. PROVED TAXI RANK IN HARDING TO NO.2. PROVED TAXI RANK IN HARDING TO NO.2. PROVED TAXI RANK IN HARDING TURN LEFT TO FIELD STREET UPON REACHING THE INTERSECTION; YOU TURN LEFT INTO LIVINGSTONE FIREY UPON REACHING THE INTERSECTION; YOU TURN LEFT TOTO LIVINGSTONE / HAWKINS STREET INTERSECTION; TURN RIGHT INTO HAWKINS STREET LEADING TO N.2. PROVED TAXI RANK IN HARDING TURN LEFT AND PROCEED UNTIL YOU UPIN TO THE RIGHT AT SINGISI ROAD AND PROCEED INTO APPROVED TAXI RANK IN HARDING TURN LEFT AND PROCEED INTO APPROVED TAXI RANK IN HARDING TURN LEFT AND PROCEED UNTIL YOU UPIN THE RIGHT INTO HAWKINS STREET LEADING TO N.2. PROCEED ALONG ROX 2AND TURN LEFT AND PROCEED INTO APPROVED TAXI RANK IN HARDING TURN LEFT TOR PLUENT VIEW REVERSE.</li> <li>12.18 22026020202000052019 - HARDING TO KWA-GGIGGA</li> <li>FROM APPROVED TAXI RANK IN HARDING TURN LEFT TO FIELD STREET INTERSECTION, TURN RIGHT INTO HAWKINS STREET LEADING TO N.2. AT HAWKINS STREET INTERSECTION, TURN RIGHT INTO HAWKINS STREET INTO NO THE LIETT AND PROCEED ALONG BIZANA ROAD UNTIL YOU UTURN TO THE LEFT AND PROCEED INTO APPROVED TAXI RANK OFFLOAD, LOAD AND RETURN ALONG THE FORWARD ROUTE IN REVERSE.</li> <li>12.19 22026D202020000052020 - HARDING TO KWAAMACHI NO THE LEFT AND PROCEED ALONG BIZANA ADO DUTIL YOU UTURN TO THE LEFT AND PROCEED ALONG BIZANA ADO DUTIL YOU UNDIN TO MAPROVED TAXI RANK UMZIMKHULU</li></ul>	12.15	22026D22026D00	0052016 - HARDING TAXI RANK TO NYI	USWA.	
<ul> <li>FROM APPROVED TAXI RANK IN HARDING TURN LEFT TO FIELD STREET UPON REACHING THE INTERSECTION, TURN LEFT INTO LIVINGSTONE STREET LIVINGSTONE/HAWKINS STREET INTERSECTION; TURN RIGHT INTO HAWKINS STREET LEADING TO N2. PRC ALONG N2 AND TURN LEFT (WEZA) PROCEED UNTIL VOU JOIN RS (MANUBER) AND TURN RIGHT AND PROCEED INTO APPROVED TAXI RANK IN RIETTLEL, OFFLOAD, LOAD AND RETURN ALONG THE FORWARD ROUTE IN REVERSE.</li> <li>12.17 22026D202020000052018 - HARDING TO NGUNJINI</li> <li>FROM APPROVED TAXI RANK IN HARDING TURN LEFT TO FIELD STREET INTERSECTION; TURN RIGHT INTO HAWKINS STREET LEADING TO N2. PROCEED ALONG N2 AND TURN LEFT AND PROCEED UNTIL YOU TURN TO THE REFORMARD ROUTE IN REVERSE.</li> <li>12.18 22026D202020D0052019 - HARDING TURN LEFT TO FIELD STREET UPON REACHING THE INTERSECTION, LEFT INTO LIVINGSTONE FIRE UNTIL APPROVED TAXI RANK IN HARDING TURN LEFT TO FIELD STREET UPON REACHING THE INTERSECTION. LEFT INTO LIVINGSTONE STREET INTO HAWKINS STREET LEADING TO N2. PROCEED ALONG N2 AND RETURN ALONG THE FORWARD ROUTE IN REVERSE.</li> <li>12.18 22026D2026D00052019 - HARDING TURN LEFT TO FIELD STREET UPON REACHING THE INTERSECTION, LEFT INTO LIVINGSTONE STREET INTERSECTION, TURN RIGHT INTO HAWKINS STREET LEADING TO N2. AT HAWKIN STREET INTERSECTION, TURN RIGHT INTO HAWKINS STREET LEADING TO N2. AT HAWKIN STREET INTERSECTION, TURN RIGHT INTO HAWKINS STREET LEADING TO N2. AT HAWKIN STREET LAND PROCEED ALONG BIZANA ROAD UNTIL YOU TURN TO THE LEFT TO KWA-GGIGQA ROAD P327 AND PROCEED INTO APPROVED TAXI RANK. IN HARDING TURN LEFT TO FIELD STREET UPON REACHING THE LIVINGSTONE / FIELD STREET INTERSECTION, TO THE LEFT TO NE. AT HAWKIN STREET LIVINGSTONE / HAWKINS STREET INTO N2. AT HAWKIN STREET LEADING TO N2. AT HAWKINS STREET INTO N2. DOT TAXI RANK. IN HARDING TURN TO FIELD STREET UPON REACHING THE LIVINGSTONE / FIELD STREET INTO N2. AT HAWKINS STREET INTO N2. AT HAWKINS STREET INTO N2. AT HAWKINS STREET INTO N2. AT HAWKINS STREET INTO N2. ADD ROUTE IN THE LEFT TO KWAADGA ROAD P327 AND PROCEE</li></ul>		STREET UNTIL Y PROCEED ALON	YOU APPROACH THE LIVINGSTONE / H NG N2 AND TURN RIGHT (EAST), PROC	AWKINS STREET INTERSECTION; TURN RIGHT	INTO HAWKINS STREET LEADING TO N2.
<ul> <li>STREET UNTIL APPROACHING THE LIVINGSTONE/HAWKINS STREET INTERSECTION; TURN RIGHT INTO HAWKINS STREET LEADING TO N2. PRC ALCOR N2 AND TURN LEFT (WEZA) PROCEED UNTIL YOU JOIN R56 (MANUBER) AND TURN RIGHT AND PROCEED INTO APPROVED TAXI RANK IN RIETVLEI. OFFLOAD, LOAD AND RETURN ALONG THE FORWARD ROUTE IN REVERSE.</li> <li>12.17 22026D22026D00052018 - HARDING TO NGUNJINI FROM APPROVED TAXI RANK IN HARDING TURN LEFT TO FIELD STREET UPON REACHING THE INTERSECTION, YOU TURN LEFT INTO LIVINGST STREET UNTIL YOU APPROACH THE LIVINGSTONE / HAWKINS STREET INTERSECTION; TURN RIGHT INTO HAWKINS STREET LEADING TO N2. PROCEED ALONG N2 AND TURN LEFT AND PROCEED UNTIL YOU TURN TO THE RIGHT AT SINGISI ROAD AND PROCEED INTO APPROVED TAXI F IN NOUNGIN. OFFLOAD, LOAD AND RETURN ALONG THE FORWARD ROUTE IN REVERSE.</li> <li>12.18 22026D202026D00052019 - HARDING TURN LEFT TO FIELD STREET UPON REACHING THE INTERSECTION, LEFT INTO LIVINGSTONE STREET UNTIL APPROACHING THE LIVINGSTONE / HAWKINS STREET INTERSECTION, TURN RIGHT INTO HAWKINS STREET LEADING TO N2. AT HAWKIN STREET TURN LEFT AND PROCEED ALONG BIZANA ROAD UNTIL YOU TURN TO THE LEFT TO KWA-GQIGQA ROAD P327 AND PROCEED ALONG BIZANA ROAD UNTIL YOU TURN TO THE LEFT TO KWA-GQIGQA ROAD P327 AND PROCEED ALONG BIZANA ROAD UNTIL YOU TURN TO THE LEFT TO KWA-GQIGQA ROAD P327 AND PROCEED INTO APPROVED TAXI RANK. OFFLOAD, LOAD AND RETURN ALONG THE FORWARD ROUTE IN REVERSE.</li> <li>12.19 22026D202020000052020 - HARDING TO KWAMACHI FROM APPROVED TAXI RANK IN HARDING TURN TO FIELD STREET UPON REACHING THE LIVINGSTONE / FIELD STREET INTERSECTION, YOU T HE FORMARD ROUTE IN REVERSE.</li> <li>12.20 22026D202026D00052020 - HARDING TO WAMACHI FROM APPROVED TAXI RANK IN HARDING TURN TO FIELD STREET UPON REACHING THE LIVINGSTONE / FIELD STREET INTERSECTION, UON T HE FORWARD ROUTE IN REVERSE.</li> <li>12.20 22026D202026D00052020 - HARDING TO UMZIMKHULU. FROM APPROVED TAXI RANK IN HARDING PROCEED ALONG HAWKINS STREET INTO N2, PROCEED UNTIN TO THE LEFT AND PROVED TAXI RAN</li></ul>	12.16	22026D22026D00	0052017 - HARDING TO RIETVLEI		
<ul> <li>FROM APPROVED TAXI RANK IN HARDING TURN LEFT TO FIELD STREET UPON REACHING THE INTERSECTION, YOU TURN LEFT INTO LIVINGST STREET UNTIL YOU APPROACH THE LIVINGSTONE / HAWKINS STREET INTERSECTION; TURN RIGHT INTO HAWKINS STREET LEADING TO N2. PROCEED ALLONG N2 AND TURN LEFT AND PROCEED UNTIL YOU TURN TO THE RIGHT AT SINGISI ROAD AND PROCEED INTO APPROVED TAXI F IN NGUNGNI. OFFLOAD, LOAD AND RETURN ALLONG THE FORWARD ROUTE IN REVERSE.</li> <li>12.18 22026D202026D00052019 - HARDING TO KWA-GQIGQA</li> <li>FROM APPROVED TAXI RANK IN HARDING TURN LEFT TO FIELD STREET UPON REACHING THE INTERSECTION, LEFT INTO LIVINGSTONE STREET INTIL APPROACHING THE LIVINGSTONE / HAWKINS STREET INTERSECTION, TURN RIGHT INTO HAWKINS STREET LEADING TO N2. AT HAWKIN STREET TURN LEFT AND PROCEED ALONG BIZANA ROAD UNTIL YOU TURN TO THE LEFT TO KWA-GQIGQA ROAD P327 AND PROCEED INTO APPROVED TAXI RANK. OFFLOAD, LOAD AND RETURN ALONG THE FORWARD ROUTE IN REVERSE.</li> <li>12.19 22026D202026D00052020 - HARDING TO KWAMACHI</li> <li>FROM APPROVED TAXI RANK IN HARDING TURN TO FIELD STREET UPON REACHING THE LIVINGSTONE / FIELD STREET INTERSECTION, YOU TI LEFT INTO LIVINGSTONE STREET UNTIL YOU APPROACH THE LIVINGSTONE / HAWKINS STREET YOU TURN TO THE LEFT AND PROCEED WITH I ROAD UNTIL YOU TURN TO THE LEFT TO KWAMACHI</li> <li>FROM APPROVED TAXI RANK IN HARDING TURN TO FIELD STREET UPON REACHING THE LIVINGSTONE / FIELD STREET INTERSECTION, YOU T LEFT INTO LIVINGSTONE STREET UNTIL YOU APPROACH THE LIVINGSTONE / HAWKINS STREET YOU TURN TO THE LEFT AND PROCEED WITH I ROAD UNTIL YOU TURN TO THE LEFT TO KWAMACHI ROAD P58 AND PROCEED INTO APPROVED TAXI RANK. OFFLOAD, LOAD AND RETURN ALONG THE FORWARD ROUTE IN REVERSE.</li> <li>12.20 22026D202026D00052021 - HARDING TO UMZIMKHULU.</li> <li>FROM APPROVED TAXI RANK IN HARDING PROCEED ALONG HAWKINS STREET INTO N2, JOIN R56 TO APPROVED TAXI RANK UMZIMKHULU.</li> <li>OFFLOAD, LOAD AND RETURN ALONG THE FORWARD ROUTE IN REVERSE.</li> <li>12.21 22026D202026D00052021 -</li></ul>		STREET UNTIL A ALONG N2 AND	APPROACHING THE LIVINGSTONE/HAV TURN LEFT (WEZA) PROCEED UNTIL Y	WKINS STREET INTERSECTION; TURN RIGHT IN YOU JOIN R56 (MANUBER) AND TURN RIGHT ANI	TO HAWKINS STREET LEADING TO N2. PROCEED
<ul> <li>STREET UNTIL YOU APPROACH THE LIVINGSTONE / HAWKINS STREET INTERSECTION; TURN RIGHT INTO HAWKINS STREET LEADING TO N2.</li> <li>PROCEED ALONG N2 AND TURN LEFT AND PROCEED UNTIL YOU TURN TO THE RIGHT AT SINGISI ROAD AND PROCEED INTO APPROVED TAXI FIN NGUNGINI. OFFLOAD, LOAD AND RETURN ALONG THE FORWARD ROUTE IN REVERSE.</li> <li>12.18 22026D22026D00052019 - HARDING TO KWA-GQIGQA</li> <li>FROM APPROVED TAXI RANK IN HARDING TURN LEFT TO FIELD STREET UPON REACHING THE INTERSECTION, LEFT INTO LIVINGSTONE STREET LEADING TO N2. AT HAWKIN STREET LEADING TO APPROVED TAXI RANK. IN HARDING TURN LEFT TO FIELD STREET UPON REACHING THE INTERSECTION, LEFT INTO LIVINGSTONE STREET LEADING TO RUNN BY THEET TURN LEFT AND PROCEED ALONG BIZANA ROAD UNTIL YOU TURN TO THE LEFT TO KWA-GQIGQA ROAD P327 AND PROCEED INTO APPROVED TAXI RANK. OFFLOAD, LOAD AND RETURN ALONG THE FORWARD ROUTE IN REVERSE.</li> <li>12.19 22026D202020B00052020 - HARDING TURN TO FIELD STREET UPON REACHING THE LIVINGSTONE / FIELD STREET INTERSECTION, YOU TI LEFT INTO TAXI RANK IN HARDING TURN TO FIELD STREET UPON REACHING THE LIVINGSTONE / FIELD STREET INTERSECTION, YOU TI LEFT INTO TAXI RANK IN HARDING TURN TO FIELD STREET UPON REACHING THE LIVINGSTONE / FIELD STREET INTERSECTION, YOU TI LEFT INTO THE LEFT TO KWAMACHI</li> <li>FROM APPROVED TAXI RANK IN HARDING TURN TO FIELD STREET UPON REACHING THE LIVINGSTONE / FIELD STREET INTO REACHING TO HE LEFT AND PROCEED WITH I ROAD UNTIL YOU JUNGSTONE STREET INTO N2, JOIN R56 TO APPROVED TAXI RANK UMZIMKHULU.</li> <li>FROM APPROVED TAXI RANK IN HARDING PROCEED ALONG HAWKINS STREET INTO N2, JOIN R56 TO APPROVED TAXI RANK UMZIMKHULU.</li> <li>OFFLOAD, LOAD AND RETURN ALONG THE FORWARD ROUTE IN REVERSE.</li> <li>12.21 22026D2006D0052021 - HARDING PROCEED ALONG HAWKINS STREET INTO N2, PROCEED UNTIL YOU JOIN GUNDRIFT/BIZANA, AND TURN INTO R56 TO APPROVED TAXI RANK HARDING PROCEED ALONG HAWKINS STREET INTO N2, PROCEED UNTIL YOU JOIN GUNDRIFT/BIZANA, AND TURN INTO R56 TO APPROVED TA</li></ul>	12.17	22026D22026D00	0052018 - HARDING TO NGUNJINI		
<ul> <li>FROM APPROVED TAXI RANK IN HARDING TURN LEFT TO FIELD STREET UPON REACHING THE INTERSECTION, LEFT INTO LIVINGSTONE STREET UNTIL APPROACHING THE LIVINGSTONE / HAWKINS STREET INTERSECTION, TURN RIGHT INTO HAWKINS STREET LEADING TO N2. AT HAWKIN STREET TURN LEFT AND PROCEED ALONG BIZANA ROAD UNTIL YOU TURN TO THE LEFT TO KWA-GQIGQA ROAD P327 AND PROCEED INTO APPROVED TAXI RANK. OFFLOAD, LOAD AND RETURN ALONG THE FORWARD ROUTE IN REVERSE.</li> <li>12.19 22026D22026D00052020 - HARDING TO KWAMACHI</li> <li>FROM APPROVED TAXI RANK IN HARDING TURN TO FIELD STREET UPON REACHING THE LIVINGSTONE / FIELD STREET INTERSECTION, YOU TI LEFT INTO LIVINGSTONE STREET UNTIL YOU APPROACH THE LIVINGSTONE / HAWKINS STREET YOU TURN TO THE LEFT AND PROCEED WITH I ROAD UNTIL YOU TURN TO THE LEFT TO KWAMACHI</li> <li>FROM APPROVED TAXI RANK IN HARDING TURN TO FIELD STREET UPON REACHING THE LIVINGSTONE / FIELD STREET INTERSECTION, YOU TI LEFT INTO LIVINGSTONE STREET UNTIL YOU APPROACH THE LIVINGSTONE / HAWKINS STREET YOU TURN TO THE LEFT AND PROCEED WITH I ROAD UNTIL YOU TURN TO THE LEFT TO KWAMACHI ROAD P58 AND PROCEED INTO APPROVED TAXI RANK. OFFLOAD, LOAD AND RETURN ALCO THE FORWARD ROUTE IN REVERSE.</li> <li>12.20 22026D2026D00052021 - HARDING TO UMZIMKHULU.</li> <li>FROM APPROVED TAXI RANK IN HARDING PROCEED ALONG HAWKINS STREET INTO N2, JOIN R56 TO APPROVED TAXI RANK UMZIMKHULU. OFFLOAD, LOAD AND RETURN ALONG THE FORWARD ROUTE IN REVERSE.</li> <li>12.21 22026D22026D00052022 - HARDING TO BIZANA.</li> <li>FROM APPROVED TAXI RANK HARDING PROCEED ALONG HAWKINS STREET INTO N2, PROCEED UNTIL YOU JOIN GUNDRIFT/BIZANA, AND TURN IN TO R56 TO APPROVED TAXI RANK IN BIZANA IN THE EASTERN CAPE. OFFLOAD, LOAD AND RETURN ALONG THE FORWARD ROUTE IN REVERSE.</li> <li>12.21 22026D22026D00052022 - HARDING TO BIZANA.</li> <li>FROM APPROVED TAXI RANK IN BIZANA IN THE EASTERN CAPE. OFFLOAD, LOAD AND RETURN ALONG THE FORWARD ROUTE FORWARD ROUTE IN REVERSE.</li> <li>12.22 22026D22026D00052024 - FROM APPROVED TAXI RANK IN HARDING PROCEED ALONG HAWK</li></ul>		STREET UNTIL Y PROCEED ALON	YOU APPROACH THE LIVINGSTONE / H NG N2 AND TURN LEFT AND PROCEED	AWKINS STREET INTERSECTION; TURN RIGHT UNTIL YOU TURN TO THE RIGHT AT SINGISI RC	INTO HAWKINS STREET LEADING TO N2.
<ul> <li>UNTIL APPROACHING THE LIVINGSTONE / HAWKINS STREET INTERSECTION, TURN RIGHT INTO HAWKINS STREET LEADING TO N2. AT HAWKIN STREET TURN LEFT AND PROCEED ALONG BIZANA ROAD UNTIL YOU TURN TO THE LEFT TO KWA-GQIGQA ROAD P327 AND PROCEED INTO APPROVED TAXI RANK. OFFLOAD, LOAD AND RETURN ALONG THE FORWARD ROUTE IN REVERSE.</li> <li>22026D22026D00052020 - HARDING TO KWAMACHI</li> <li>FROM APPROVED TAXI RANK IN HARDING TURN TO FIELD STREET UPON REACHING THE LIVINGSTONE / FIELD STREET INTERSECTION, YOU TI LEFT INTO LIVINGSTONE STREET UNTIL YOU APPROACH THE LIVINGSTONE / HAWKINS STREET YOU TURN TO THE LEFT AND PROCEED WITH I ROAD UNTIL YOU TURN TO THE LEFT TO KWAMACHI ROAD P58 AND PROCEED INTO APPROVED TAXI RANK. OFFLOAD, LOAD AND RETURN ALO THE FORWARD ROUTE IN REVERSE.</li> <li>22026D22026D00052021 - HARDING TO UMZIMKHULU.</li> <li>FROM APPROVED TAXI RANK IN HARDING PROCEED ALONG HAWKINS STREET INTO N2, JOIN R56 TO APPROVED TAXI RANK UMZIMKHULU. OFFLOAD, LOAD AND RETURN ALONG THE FORWARD ROUTE IN REVERSE.</li> <li>22026D22026D00052022 - HARDING TO BIZANA.</li> <li>FROM APPROVED TAXI RANK HARDING PROCEED ALONG HAWKINS STREET INTO N2, PROCEED UNTIL YOU JOIN GUNDRIFT/BIZANA, AND TURN INTO R56 TO APPROVED TAXI RANK IN BIZANA IN THE EASTERN CAPE. OFFLOAD, LOAD AND RETURN ALONG THE FORWARD ROUTE FORWARD ROUTE IN REVERSE.</li> <li>22026D22026D00052024 - FROM APPROVED TAXI RANK IN BIZANA IN THE EASTERN CAPE. OFFLOAD, LOAD AND RETURN ALONG THE FORWARD ROUTE FORWARD ROUTE IN REVERSE.</li> <li>22026D22026D00052024 - FROM APPROVED TAXI RANK IN HARDING PROCEED ALONG HAWKINS STREET INTO N2, PROCEED UNTIL YOU JOIN GUNDRIFT/BIZANA, AND TURN ROUTE IN REVERSE.</li> <li>22026D22026D00052024 - FROM APPROVED TAXI RANK IN HARDING PROCEED ALONG HAWKINS STREET INTO N2, PROCEED TOWARDS KOKST. THEN TURN LEFT INTO N2 TOWARDS UMTATA, TURN LEFT INTO R61 (PHAKADE) PROCEED INTO APPROVED TAXI RANK IN FLAGSTAFF. OFFLOAD, LOAD AND RETURN ALONG THE FORWARD ROUTE IN REVERSE.</li> <li>ALTERNATIVELY: TURN</li></ul>	12.18	22026D22026D00	0052019 - HARDING TO KWA-GQIGQA		
<ul> <li>FROM APPROVED TAXI RANK IN HARDING TURN TO FIELD STREET UPON REACHING THE LIVINGSTONE / FIELD STREET INTERSECTION, YOU TURN TO LIVINGSTONE STREET UNTIL YOU APPROACH THE LIVINGSTONE / HAWKINS STREET YOU TURN TO THE LEFT AND PROCEED WITH I ROAD UNTIL YOU TURN TO THE LEFT TO KWAMACHI ROAD P58 AND PROCEED INTO APPROVED TAXI RANK. OFFLOAD, LOAD AND RETURN ALC THE FORWARD ROUTE IN REVERSE.</li> <li>12.20 22026D2026D00052021 - HARDING TO UMZIMKHULU.</li> <li>FROM APPROVED TAXI RANK IN HARDING PROCEED ALONG HAWKINS STREET INTO N2, JOIN R56 TO APPROVED TAXI RANK UMZIMKHULU. OFFLOAD, LOAD AND RETURN ALONG THE FORWARD ROUTE IN REVERSE.</li> <li>12.21 22026D22026D00052022 - HARDING TO BIZANA.</li> <li>FROM APPROVED TAXI RANK HARDING PROCEED ALONG HAWKINS STREET INTO N2, PROCEED UNTIL YOU JOIN GUNDRIFT/BIZANA, AND TURN INTO RS6 TO APPROVED TAXI RANK HARDING PROCEED ALONG HAWKINS STREET INTO N2, PROCEED UNTIL YOU JOIN GUNDRIFT/BIZANA, AND TURN INTO RS6 TO APPROVED TAXI RANK HARDING PROCEED ALONG HAWKINS STREET INTO N2, PROCEED UNTIL YOU JOIN GUNDRIFT/BIZANA, AND TURN ROUTE IN REVERSE.</li> <li>12.22 22026D20026D00052024 - FROM APPROVED TAXI RANK IN BIZANA IN THE EASTERN CAPE. OFFLOAD, LOAD AND RETURN ALONG THE FORWARD ROUTE FORWARD ROUTE IN REVERSE.</li> <li>12.22 22026D20026D00052024 - FROM APPROVED TAXI RANK IN HARDING PROCEED ALONG HAWKINS STREET INTO N2, PROCEED TOWARDS KOKST. THEN TURN LEFT INTO N2 PROVED TAXI RANK IN FLAGSTAFF. OFFLOAD, LOAD AND RETURN ALONG THE FORWARD ROUTE IN REVERSE.</li> <li>12.22 22026D20026D00052024 - FROM APPROVED TAXI RANK IN HARDING PROCEED ALONG HAWKINS STREET INTO N2, PROCEED TOWARDS KOKST. THEN TURN LEFT INTO N2 PROVED TAXI RANK IN FLAGSTAFF. OFFLOAD, LOAD AND RETURN ALONG THE FORWARD ROUTE IN REVERSE.</li> <li>ALTERNATIVELY: TURN AT MAGUSHENI (R61) TOWARDS BIZANA, TURN LEFT AND JOIN HARDING ROAD AT THE NOMLACU TURN OFF PROCEED</li> </ul>		UNTIL APPROAC STREET TURN I	CHING THE LIVINGSTONE / HAWKINS S LEFT AND PROCEED ALONG BIZANA R	STREET INTERSECTION, TURN RIGHT INTO HAW ROAD UNTIL YOU TURN TO THE LEFT TO KWA-G	KINS STREET LEADING TO N2. AT HAWKINS
<ul> <li>LEFT INTO LIVINGSTONE STREET UNTIL YOU APPROACH THE LIVINGSTONE / HAWKINS STREET YOU TURN TO THE LEFT AND PROCEED WITH I ROAD UNTIL YOU TURN TO THE LEFT TO KWAMACHI ROAD P58 AND PROCEED INTO APPROVED TAXI RANK. OFFLOAD, LOAD AND RETURN ALC THE FORWARD ROUTE IN REVERSE.</li> <li>22026D22026D00052021 - HARDING TO UMZIMKHULU.</li> <li>FROM APPROVED TAXI RANK IN HARDING PROCEED ALONG HAWKINS STREET INTO N2, JOIN R56 TO APPROVED TAXI RANK UMZIMKHULU. OFFLOAD, LOAD AND RETURN ALONG THE FORWARD ROUTE IN REVERSE.</li> <li>22026D22026D00052022 - HARDING TO BIZANA.</li> <li>FROM APPROVED TAXI RANK HARDING PROCEED ALONG HAWKINS STREET INTO N2, PROCEED UNTIL YOU JOIN GUNDRIFT/BIZANA, AND TURN INTO R56 TO APPROVED TAXI RANK HARDING PROCEED ALONG HAWKINS STREET INTO N2, PROCEED UNTIL YOU JOIN GUNDRIFT/BIZANA, AND TURN INTO R56 TO APPROVED TAXI RANK IN BIZANA IN THE EASTERN CAPE. OFFLOAD, LOAD AND RETURN ALONG THE FORWARD ROUTE FORWARD ROUTE IN REVERSE.</li> <li>22026D22026D00052024 - FROM APPROVED TAXI RANK IN HARDING PROCEED ALONG HAWKINS STREET INTO N2, PROCEED TOWARDS KOKST. THEN TURN LEFT INTO N2 TOWARDS UMTATA, TURN LEFT INTO R61 (PHAKADE) PROCEED INTO APPROVED TAXI RANK IN FLAGSTAFF. OFFLOAD, LOAD AND RETURN ALONG THE FORWARD ROUTE IN REVERSE.</li> <li>ALTERNATIVELY: TURN AT MAGUSHENI (R61) TOWARDS BIZANA, TURN LEFT AND JOIN HARDING ROAD AT THE NOMLACU TURN OFF PROCEED</li> </ul>	12.19	22026D22026D00	0052020 - HARDING TO KWAMACHI		
<ul> <li>FROM APPROVED TAXI RANK IN HARDING PROCEED ALONG HAWKINS STREET INTO N2, JOIN R56 TO APPROVED TAXI RANK UMZIMKHULU. OFFLOAD, LOAD AND RETURN ALONG THE FORWARD ROUTE IN REVERSE.</li> <li>12.21 22026D22026D00052022 - HARDING TO BIZANA.</li> <li>FROM APPROVED TAXI RANK HARDING PROCEED ALONG HAWKINS STREET INTO N2, PROCEED UNTIL YOU JOIN GUNDRIFT/BIZANA, AND TURN INTO R56 TO APPROVED TAXI RANK HARDING PROCEED ALONG HAWKINS STREET INTO N2, PROCEED UNTIL YOU JOIN GUNDRIFT/BIZANA, AND TURN INTO R56 TO APPROVED TAXI RANK IN BIZANA IN THE EASTERN CAPE. OFFLOAD, LOAD AND RETURN ALONG THE FORWARD ROUTE FORWARD ROUTE IN REVERSE.</li> <li>12.22 22026D22026D00052024 - FROM APPROVED TAXI RANK IN HARDING PROCEED ALONG HAWKINS STREET INTO N2, PROCEED TOWARDS KOKST. THEN TURN LEFT INTO N2 TOWARDS UMTATA, TURN LEFT INTO R61 (PHAKADE) PROCEED INTO APPROVED TAXI RANK IN FLAGSTAFF. OFFLOAD, LOAD AND RETURN ALONG THE FORWARD ROUTE IN REVERSE.</li> <li>ALTERNATIVELY: TURN AT MAGUSHENI (R61) TOWARDS BIZANA, TURN LEFT AND JOIN HARDING ROAD AT THE NOMLACU TURN OFF PROCEED</li> </ul>		LEFT INTO LIVIN ROAD UNTIL YO	IGSTONE STREET UNTIL YOU APPROA DU TURN TO THE LEFT TO KWAMACHI I	ACH THE LIVINGSTONE / HAWKINS STREET YOU	TURN TO THE LEFT AND PROCEED WITH BIZANA
OFFLOAD, LOAD AND RETURN ALONG THE FORWARD ROUTE IN REVERSE.         12.21       22026D22026D00052022 - HARDING TO BIZANA.         FROM APPROVED TAXI RANK HARDING PROCEED ALONG HAWKINS STREET INTO N2, PROCEED UNTIL YOU JOIN GUNDRIFT/BIZANA, AND TURN INTO R56 TO APPROVED TAXI RANK IN BIZANA IN THE EASTERN CAPE. OFFLOAD, LOAD AND RETURN ALONG THE FORWARD ROUTE FORWARD ROUTE IN REVERSE.         12.22       22026D22026D00052024 - FROM APPROVED TAXI RANK IN HARDING PROCEED ALONG HAWKINS STREET INTO N2, PROCEED TOWARDS KOKST, THEN TURN LEFT INTO N2 TOWARDS UMTATA, TURN LEFT INTO R61 (PHAKADE) PROCEED INTO APPROVED TAXI RANK IN FLAGSTAFF. OFFLOAD, LOAD AND RETURN ALONG THE FORWARD ROUTE IN REVERSE.         ALTERNATIVELY: TURN AT MAGUSHENI (R61) TOWARDS BIZANA, TURN LEFT AND JOIN HARDING ROAD AT THE NOMLACU TURN OFF PROCEED	12.20	22026D22026D00	0052021 - HARDING TO UMZIMKHULU.		
<ul> <li>12.21 22026D2026D00052022 - HARDING TO BIZANA.</li> <li>FROM APPROVED TAXI RANK HARDING PROCEED ALONG HAWKINS STREET INTO N2, PROCEED UNTIL YOU JOIN GUNDRIFT/BIZANA, AND TURN INTO R56 TO APPROVED TAXI RANK IN BIZANA IN THE EASTERN CAPE. OFFLOAD, LOAD AND RETURN ALONG THE FORWARD ROUTE FORWARD ROUTE IN REVERSE.</li> <li>12.22 22026D20026D00052024 - FROM APPROVED TAXI RANK IN HARDING PROCEED ALONG HAWKINS STREET INTO N2, PROCEED TOWARDS KOKST. THEN TURN LEFT INTO N2 TOWARDS UMTATA, TURN LEFT INTO R61 (PHAKADE) PROCEED INTO APPROVED TAXI RANK IN FLAGSTAFF. OFFLOAD, LOAD AND RETURN ALONG THE FORWARD ROUTE IN REVERSE.</li> <li>ALTERNATIVELY: TURN AT MAGUSHENI (R61) TOWARDS BIZANA, TURN LEFT AND JOIN HARDING ROAD AT THE NOMLACU TURN OFF PROCEED</li> </ul>					) APPROVED TAXI RANK UMZIMKHULU.
INTO RS6 TO APPROVED TAXI RANK IN BIZANA IN THE EASTERN CAPE. OFFLOAD, LOAD AND RETURN ALONG THE FORWARD ROUTE FORWARD ROUTE IN REVERSE.           12.22         22026022026000052024 - FROM APPROVED TAXI RANK IN HARDING PROCEED ALONG HAWKINS STREET INTO N2, PROCEED TOWARDS KOKST, THEN TURN LEFT INTO N2 TOWARDS UMTATA, TURN LEFT INTO R61 (PHAKADE) PROCEED INTO APPROVED TAXI RANK IN FLAGSTAFF. OFFLOAD, LOAD AND RETURN ALONG THE FORWARD ROUTE IN REVERSE.           ALTERNATIVELY: TURN AT MAGUSHENI (R61) TOWARDS BIZANA, TURN LEFT AND JOIN HARDING ROAD AT THE NOMLACU TURN OFF PROCEED	12.21	, -			
THEN TURN LEFT INTO N2 TOWARDS UMTATA, TURN LEFT INTO R61 (PHAKADE) PROCEED INTO APPROVED TAXI RANK IN FLAGSTAFF. OFFLOAD, LOAD AND RETURN ALONG THE FORWARD ROUTE IN REVERSE. ALTERNATIVELY: TURN AT MAGUSHENI (R61) TOWARDS BIZANA, TURN LEFT AND JOIN HARDING ROAD AT THE NOMLACU TURN OFF PROCEED		INTO R56 TO AP	PROVED TAXI RANK IN BIZANA IN THE		
	12.22	THEN TURN LEF	T INTO N2 TOWARDS UMTATA, TURN	LEFT INTO R61 (PHAKADE) PROCEED INTO APP	
			1: TURN AT MAGUSHENI (R61) TOWAR	DS BIZANA, TURN LEFT AND JOIN HARDING ROA	AD AT THE NOMLACU TURN OFF PROCEED TO
12.23 22026D22026D00052025 - FROM APPROVED TAXI RANK IN HARDING PROCEED ALONG HAWKINS STREET INTO N2, PROCEED AND PASS KOKST. AND TURN LEFT TOWARDS UMTATA AND TURN LEFT INTO R61 (PHAKADE) PROCEDD AND TURN RIGHT AT MAGUSHENI AND PROCEED TO FLAGSTAFF (DROP OFF), PROCEED ALONG R61 TO LUSIKISIKI TAXI RANK. OFFLOAD, LOAD AND RETURN ALONG THE FORWARD ROUTE IN REV ALTERNATIVELY TURN AT MAGUSHENI (R61) TOWARDS BIZANA, TURN LEFT AND JOIN HARDING ROAD AT THE NOMLACU TURN OFF AND PROC TO HARDING.	12.23	AND TURN LEFT FLAGSTAFF (DR ALTERNATIVEL)	TOWARDS UMTATA AND TURN LEFT ROP OFF), PROCEED ALONG R61 TO LU	INTO R61 (PHAKADE) PROCEDD AND TURN RIG JSIKISIKI TAXI RANK. OFFLOAD, LOAD AND RET	HT AT MAGUSHENI AND PROCEED TO URN ALONG THE FORWARD ROUTE IN REVERSE.
12.24 22026D22067A10052006 - HARDING TO PORT SHEPSTONE	12.24	22026D22067A10	0052006 - HARDING TO PORT SHEPSTO	ONE	
UPON LEAVING HARDING TAXI RANK, TURN LEFT TO FIELD STREET UPON REACHING THE INTERSECTION, TURN LEFT INTO LIVINGSTONE STRI UNTIL APPROACHING THE LIVINGSTONE / HAWKINS STREET INTERSECTION, AND TURN RIGHT INTO HAWKINS STREET LEADING TO N2. PROCE ALONG N2, TURN TO THE RIGHT (EAST) AND PROCEED TO APPROVED TAXI RANK IN PORT SHEPSTONE. OFFLOAD, LOAD AND RETURN ALONG FORWARD ROUTE IN REVERSE.		UNTIL APPROAC ALONG N2, TUR	CHING THE LIVINGSTONE / HAWKINS S IN TO THE RIGHT (EAST) AND PROCEE	STREET INTERSECTION, AND TURN RIGHT INTO	HAWKINS STREET LEADING TO N2. PROCEED

		<b>transport</b> Department: Transport Province of KwaZulu-Natal	GAZETTE LGKZNG47-2023-FEB REGION: ALL
12.25	FROM HARDING APPROACHING LEFT (WEST) PF PIETERMARITZE APPROVED TAX	THE LIVINGSTONE / HAWKINS STREET INTERSEC ROCEED UNTIL TURNING RIGHT TO R56. PROCEEE BURG EITHER TURN LEFT INTO COLLEGE ROAD O	SURG. REACHING THE INTERSECTION, TURN LEFT INTO LIVINGSTONE STREET UNTIL ION AND TURN RIGHT INTO HAWKINS STREET LEADING TO N2. AT N2, TURN TO THE ALONG R56 AND PASS UMZIMKULU, IXOPO, RICHMOND, AND AT I TURN LEFT INTO COMMERCIAL ROAD UNTIL JOINING LONGMARKET STREET INTO IND RETURN ALONG THE FORWARD ROUTE IN REVERSE.
12.26	FROM APPROVI	ANDRA ROAD INTO COMMERCIAL STREET IN PIET HLEHEM, SENEKAL, WINBURG, JOIN R73 TO VIRGIN	KINS STREET INTO N2, JOIN R56, PASS UMZIMKHULU, RICHMOND, THORNVILLE, FRMARITZBURG, JOIN N3 AND PASS HOWICK, MOOI RIVER, HARRISMITH, JOIN N5 IIA INTO WELKOM TAXI RANK. OFFLOAD, LOAD AND RETURN ALONG THE FORWARD

		transport		CAZETTE
23		Department:		GAZETTE
		Transport		LGKZNG47-2023-FEB
	ALANDAR SAIL	Province of KwaZulu-Natal		REGION: ALL
1)	Application Nun	nber: APP0151118	2)	Gazette Number: LGKZNG47-2023-FEB
	Applicant: NS D ID NO. 70020808		4)	Applicant Address: P.O BOX 370
		UTHUKANI TAXI ASSOCIATION (HARDING)		HARDING 4680
	Existing Licence ID NO. NOT APF	e Holder: NOT APPLICABLE PLICABLE	6)	Existing Licence Holder Address: NOT APPLICABLE
7)	Type of applicat	ion: NEW OPERATING LICENCE	8)	Operating Licence Number: NOTAVAILABLE
	Vehicle Type: M		10)	1 X 15 (SEATED) + 0 (STANDING)
	Region: UGU-O			
12.1		0150038 - HARDING TO MATATIELE		
	LIVINGSTONE S AT N2 TURN TO AND USE THE S	TREET UNTIL YOU APPROACH LIVINGSTONE HAWKINS S LEFT (WEST), PROCEED VIA KOKSTAD (OFF LOAD), CED AME ROUTE ON RETURN.	TREET INT	ET, UPON REACHING THE INTERSECTION TURN LEFT INTO ERSECTION, TURN RIGHT INTO HAWKINS STREET LEADING TO N2, FF – LOAD ) PROCEED UNTIL YOU REACH MATATIELE TAXI RANK
12.2		0150056 - HARDING TO CARLETONVILLE (NW)		
	LIVINGSTONE S AT N2 JOIN R56,	ED TAXI RANK IN HARDING EXIT AND TURN LEFT TO FIEL TREET UNTIL YOU APPROACH LIVINGSTONE /HAWKINS 3 PASS UMZIMKULU, IXOPO, MOOI RIVER, HARRISMITH, W DP & PASS) JOIN M2 TO CARLETON TAXI RANK AND ON R	STREET INT	ERSECTION, TURN RIGHT INTO HAWKINS STREET LEADING TO N2 LERS, VEREENINING (DROP & PASS), JOIN M2 TO CARTONVILLE
12.3	2100HE6100G71	0150059 - HARDING TO ORKNEY		
	LIVINGSTONE S N2, AT N2 JOIN F	R56 PASS UMZIMKULU, IXOPO, RICHMOND, PIETERMARI I JRN TOWARDS BETLEHEM, PASS BETLEHEM, LANDRY& I	STREET IN ZBURG (DI	UPON REACHING THE INTERSECTION TURN LEFT INTO TERSECTION, TURN RIGHT INTO HAWKINS STREET LEADING TO ROP AND PASS), JOIN THE N3 PASS HOWICK, MOOI RIVER, D AND STRAIGHT TO THE TAXI RANK IN ORKNEY AND USE THE
12.4	2100HE6100IN10	150055 - HARDING TO RUSTENBURG		
	LIVINGSTONE S N2 JOIN R56, PA N1 NORTH GOIN	SS UMZIMKULU, IXOPO, RICHMOND, PIETERMARITZBUR	STREET IN G (DROP AI	UPON REACHING THE INTERSECTION TURN LEFT INTO TERSECTION, TURN RIGHT INTO HAWKINS STREET LEADING N2 AT ND PASS), JOIN N3 TO JOHANNESBURG PROCEED UNTIL YOU JOIN SEED UNTIL JOINING R511 PROCEED TO N4 TO RUSTENBURG TAXI
12.5	22026D11008Z10	0052026 - HARDING TO JOHANNESBURG		
	AND JOIN ALEXA	ANDRA ROAD INTO COMMERCIAL STREET IN PIETERMAF ELBERG, BOKSBURG, SPRUIT, ALBERTON AND JOINING N	ITZBURG, 4 12 TO RISS	TO N2, JOIN R56, PASS UMZIMKHULU, RICHMOND, THORNVILLE, JOIN N3 AND PASS HOWICK, MOOI RIVER, HARRISMITH, WARDEN, K STREET AND TURN RIGHT INTO DE VILLIERS IN JOHANNESBURG JRG. OFFLOAD, LOAD AND RETURN ALONG THE FORWARD ROUTE
12.6	22026D21004R10	0052004 - HARDING TAXI RANK TO DURBAN.		
	APPROVED TAXI RANK IN HARDING, TURN LEFT TO FIELD STREET UPON REACHING THE INTERSECTION, TURN LEFT INTO LIVINGSTONE STREET UNTIL APPROACHING LIVINGSTONE / HAWKINS STREET INTERSECTION, TURN RIGHT INTO HAWKINS STREET LEADING TO N2. PROCEED ALONG N2 AND TURN TO THE RIGHT (EAST) PROCEED AND TURN LEFT INTO JOYNER ROAD, TURN LEFT INTO PROSPECTON ROAD, TURN RIGHT TO WILCOX ROAD, TURN RIGHT TO OLD MAIN ROAD (TE HUIS), TURN RIGHT TO MOBENI ROAD JOIN HIMALAYAS ROAD (PENDLEBURY ROAD), TO RANK 59A (OFFLOAD & LOAD), (SWINTON ROAD), PROCEED TO N2 UNTIL YOU JOIN SMITH STREET, WARWICK AVENUE, OLD DUTCH ROAD, CENTENARY UNTIL YOU JOIN SMITH STREET, WARWICK AVENUE, OLD DUTCH ROAD, CENTENARY UNTIL YOU REACH RANK B. OFFLOAD, LOAD AND RETURN ALONG THE FORWARD ROUTE IN REVERSE.			
12.7	22026D22024E10	0052009 - HARDING TAXI RANK TO KOKSTAD.		
	STREET UNTIL Y PROCEED ALON	YOU APPROACH THE LIVINGSTONE / HAWKINS STREET IN	ITERSECTI	EACHING THE INTERSECTION, TURN LEFT INTO LIVINGSTONE ON TURN RIGHT INTO HAWKINS STREET LEADING TO N2. OVED TAXI RANK IN KOKSTAD TAXI RANK OFFLOAD, LOAD AND
12.8	22026D22026D00	0052007 - HARDING TAXI RANK TO IZINGOLWENI.		
	STREET UNTIL Y PROCEED ALON	YOU APPROACH THE LIVINGSTONE / HAWKINS STREET IN	NTERSECTI	EACHING THE INTERSECTION YOU TURN LEFT INTO LIVINGSTONE ON; TURN RIGHT INTO HAWKINS STREET LEADING TO N2. TO THE RIGHT INTO APPROVED TAXI RANK IN IZINGOLWENI.
12.9	22026D22026D00	0052010 - HARDING TAXI RANK TO EGUGWINI.		
	STREET UNTIL A PROCEED ALON TAXI RANK IN G	APPROACHING THE LIVINGSTONE / HAWKINS STREET IN IG N2 AND TURN TO THE RIGHT, PROCEED UNTIL YOU TI UGWINI. OFFLOAD, LOAD AND RETURN ALONG THE FOR	FERSECTIC	E LEFT TO UMZIMKULU ROAD AND PROCEED INTO APPROVED
12.10		0052011 - HARDING TO KWA-JALI		
	STREET UNTIL A	APPROACHING THE LIVINGSTONE / HAWKINS STREET IN	FERSECTIC	CHING THE INTERSECTION, TURN LEFT INTO LIVINGSTONE IN; AND TURN RIGHT INTO HAWKINS STREET LEADING TO N2. EFT (WEZA ROAD), PROCEED AGAIN INTO APPROVED TAXI RANK N REVERSE.

## CONTINUES ON PAGE 258 OF BOOK 3

Printed by and obtainable from the Government Printer, Bosman Street, Private Bag X85, Pretoria, 0001. Contact Centre Tel: 012-748 6200. eMail: info.egazette@gpw.gov.za Publications: Tel: (012) 748 6053, 748 6061, 748 6065

This gazette is also available free online at www.gpwonline.co.za



KwaZulu-Natal Province KwaZulu-Natal Provinsie

Isifundazwe saKwaZulu-Natali

## Provincial Gazette • Provinsiale Koerant • Igazethi Yesifundazwe


(Registered at the post office as a newspaper) • (As 'n nuusblad by die poskantoor geregistreer) (Irejistiwee njengephephandaba eposihhovisi)

Vol: 17

PIETERMARITZBURG 23 MARCH 2023 23 MAART 2023

No: 2523

Part 3 of 3



a

		<b>transport</b> Department: Transport Province of KwaZulu-Natal		GAZETTE LGKZNG47-2023-FEB REGION: ALL
12.11	FROM APPROVE	APPROACHING THE LIVINGSTONE / HAW TURN LEFT (WEST) PROCEEDS INTO AF	KINS STREET INTERSECTION; TURN RIGHT	ERSECTION, YOU TURN LEFT INTO LIVINGSTONE INTO HAWKINS STREET LEADING TO N2. PROCEED AD). OFFLOAD, LOAD AND RETURN ALONG THE
12.12	22026D22026D00052013 - HARDING TAXI RANK TO WEZA SAWMILL. FROM APPROVED TAXI RANK IN HARDING TURN LEFT TO FIELD STREET UPON REACHING THE INTERSECTION, TURN LEFT INTO LIVINGSTONE STREET UNTIL YOU APPROACH THE LIVINGSTONE / HAWKINS STREET INTERSECTION; TURN RIGHT INTO HAWKINS STREET LEADING TO N2. PROCEED ALONG N2 AND TURN LEFT (WEZA ROAD) INTO APPROVED TAXI RANK IN SAWMILL. OFFLOAD, LOAD AND RETURN ALONG THE FORWARD ROUTE IN REVERSE.			
12.13	FROM APPROVE	APPROACHING THE LIVINGSTONE / HAW TURN RIGHT (EAST), PROCEED INTO AP	O FIELD STREET UPON REACHING THE INTE KINS STREET INTERSECTION, TURN RIGHT	ERSECTION TURN LEFT INTO LIVINGSTONE INTO HAWKINS STREET LEADING TO N2. PROCEED DAD, LOAD AND RETURN ALONG THE FORWARD
12.14	FROM APPROVE	APPROACHING LIVINGSTONE / HAWKINS TURN RIGHT (EAST), PROCEED INTO AP	STREET INTERSECTION, TURN RIGHT INTO	ERSECTION, TURN LEFT INTO LIVINGSTONE HAWKINS STREET LEADING TO N2. PROCEED ID, LOAD AND RETURN ALONG THE FORWARD
12.15	FROM APPROVE	YOU APPROACH THE LIVINGSTONE / HAV IG N2 AND TURN RIGHT (EAST), PROCEE	O FIELD STREET UPON REACHING THE INTE VKINS STREET INTERSECTION; TURN RIGHT	ERSECTION, YOU TURN LEFT INTO LIVINGSTONE FINTO HAWKINS STREET LEADING TO N2. OFFLOAD, LOAD AND RETURN ALONG THE
12.16	FROM APPROVE STREET UNTIL A ALONG N2 AND	APPROACHING THE LIVINGSTONE/HAWK	INS STREET INTERSECTION; TURN RIGHT IN J JOIN R56 (MANUBER) AND TURN RIGHT AN	ERSECTION, TURN LEFT INTO LIVINGSTONE NTO HAWKINS STREET LEADING TO N2. PROCEED ND PROCEED INTO APPROVED TAXI RANK IN
12.17	FROM APPROVE STREET UNTIL Y PROCEED ALON	OU APPROACH THE LIVINGSTONE / HAV	VKINS STREET INTERSECTION; TURN RIGHT	ERSECTION, YOU TURN LEFT INTO LIVINGSTONE F INTO HAWKINS STREET LEADING TO N2. OAD AND PROCEED INTO APPROVED TAXI RANK
12.18	FROM APPROVE UNTIL APPROAC STREET TURN	CHING THE LIVINGSTONE / HAWKINS STF LEFT AND PROCEED ALONG BIZANA RO/	D FIELD STREET UPON REACHING THE INTE REET INTERSECTION, TURN RIGHT INTO HAV DO UNTIL YOU TURN TO THE LEFT TO KWA-G LONG THE FORWARD ROUTE IN REVERSE.	ERSECTION, LEFT INTO LIVINGSTONE STREET WKINS STREET LEADING TO N2. AT HAWKINS GQIGQA ROAD P327 AND PROCEED INTO
12.19	FROM APPROVE LEFT INTO LIVIN ROAD UNTIL YO	IGSTONE STREET UNTIL YOU APPROACI	H THE LIVINGSTONE / HAWKINS STREET YO	ONE / FIELD STREET INTERSECTION, YOU TURN U TURN TO THE LEFT AND PROCEED WITH BIZANA XI RANK. OFFLOAD, LOAD AND RETURN ALONG
12.20	FROM APPROVE	2052021 - HARDING TO UMZIMKHULU. ED TAXI RANK IN HARDING PROCEED AL ) AND RETURN ALONG THE FORWARD R	ONG HAWKINS STREET INTO N2, JOIN R56 T OUTE IN REVERSE.	O APPROVED TAXI RANK UMZIMKHULU.
12.21	FROM APPROVE	PROVED TAXI RANK IN BIZANA IN THE E		ITIL YOU JOIN GUNDRIFT/BIZANA, AND TURN LEFT RN ALONG THE FORWARD ROUTE FORWARD
12.22	22026D22026D00 THEN TURN LEF OFFLOAD, LOAE	0052024 - FROM APPROVED TAXI RANK I TT INTO N2 TOWARDS UMTATA, TURN LE ) AND RETURN ALONG THE FORWARD R	FT INTO R61 (PHAKADE) PROCEED INTO AP OUTE IN REVERSE.	
12.23	HARDING. 22026D22026D0 AND TURN LEFT FLAGSTAFF (DR	0052025 - FROM APPROVED TAXI RANK I TOWARDS UMTATA AND TURN LEFT IN OP OFF), PROCEED ALONG R61 TO LUSI	N HARDING PROCEED ALONG HAWKINS STI FO R61 (PHAKADE) PROCEDD AND TURN RIG KISIKI TAXI RANK. OFFLOAD, LOAD AND RE	DAD AT THE NOMLACU TURN OFF PROCEED TO REET INTO N2, PROCEED AND PASS KOKSTAD GHT AT MAGUSHENI AND PROCEED TO TURN ALONG THE FORWARD ROUTE IN REVERSE. DAD AT THE NOMLACU TURN OFF AND PROCEED
12.24	22026D22067A10 UPON LEAVING UNTIL APPROAC ALONG N2, TUR	CHING THE LIVINGSTONE / HAWKINS STR	ELD STREET UPON REACHING THE INTERSE	CTION, TURN LEFT INTO LIVINGSTONE STREET D HAWKINS STREET LEADING TO N2. PROCEED ONE. OFFLOAD, LOAD AND RETURN ALONG THE

		<b>transport</b> Department: Transport <b>Province of KwaZulu-Natal</b>	GAZETTE LGKZNG47-2023-FEB REGION: ALL
12.25	FROM HARDING APPROACHING LEFT (WEST) PF PIETERMARITZE APPROVED TAX	THE LIVINGSTONE / HAWKINS STREET INTERSECTION ROCEED UNTIL TURNING RIGHT TO R56. PROCEED ALC	ACHING THE INTERSECTION, TURN LEFT INTO LIVINGSTONE STREET UNTIL I AND TURN RIGHT INTO HAWKINS STREET LEADING TO N2. AT N2, TURN TO THE DNG R56 AND PASS UMZIMKULU, IXOPO, RICHMOND, AND AT IRN LEFT INTO COMMERCIAL ROAD UNTIL JOINING LONGMARKET STREET INTO
12.26	FROM APPROVI	ANDRA ROAD INTO COMMERCIAL STREET IN PIETERN HLEHEM, SENEKAL, WINBURG, JOIN R73 TO VIRGINIA I	S STREET INTO N2, JOIN R56, PASS UMZIMKHULU, RICHMOND, THORNVILLE, IARITZBURG, JOIN N3 AND PASS HOWICK, MOOI RIVER, HARRISMITH, JOIN N5 NTO WELKOM TAXI RANK. OFFLOAD, LOAD AND RETURN ALONG THE FORWARD

		transport		GAZETTE
9		Department:		LGKZNG47-2023-FEB
4	ALL ALL ALL ALL ALL ALL ALL ALL ALL ALL	Transport Province of KwaZulu-Natal		REGION: ALL
1)	Application Num	<b>iber:</b> APP0151122	2)	Gazette Number: LGKZNG47-2023-FEB
<b>'</b>	Applicant: WH M ID NO. 38121151 Association: SIZ		4)	Applicant Address: P.O BOX 7388 MADADENI 2951
	Existing Licence ID NO. NOT APP	Holder: NOT APPLICABLE LICABLE	6)	Existing Licence Holder Address: NOT APPLICABLE
7)	Type of applicat	ion: NEW OPERATING LICENCE	8)	Operating Licence Number: LGKZN0103000805
9)	Vehicle Type: M	INIBUS	10)	1 X 13 (SEATED) + 0 (STANDING)
11)	Region: AMAJUE	ЗА		
12.1	2202BQ2202BQ0	0047498 - NEWCASTLE TO VRYHEID		
	WITH N11,TURN	RIGHT P483 ROAD, TURN RIGHT TO R34 ROAD, TURN LEF	T AT BLLOI	MARRCHISON STREET, RIGHT INTO ALLEN STREET CONTINUE ) RIVER TO R34 ROAD INTO VRYHEID JOIN KERK STREET UP TO I: PASSENGER TO BE PICKED AND DROPPED OF AT BLOOD RIVER
12.2	2202BQ2202BQ0	0047491 - OSIZWENI TO NEWCASTLE - MADADENI		
		I TO MADADENI FROM OSIZWENI TOWNSHIP ALL SECTIO U,KHUZANI THEN TURN RIGHT AT TEKU TO JOIN BR1.	NS USING	AUTHORISED PUBLIC ROAD TRANSPORT TO JOIN P483 AT
12.3	2202BQ2202BQ0	0047492 - OSIZWENI TO NEWCASTLE - MADADENI		
	ALL SECTION AT OSIZWENI TOWNSHIP TO JOIN P483 AT JACKALSPAN PASSING EMPOMPINI TEKU,KHUZANI THEN TURN RIGHT TO JOIN BR2 INTO MADADENI PASSING BREUERY THEN USE ANY OTHER AUTHORISED PUBLIC TRANSPORT ROUTE VIA MADADENI SHOPPING CENTER,AMAJUBA REGIONAL OFFICE USE ALL RANKING AND SHOPPING FACILITIES.			
12.4	OSIZWENI TO NI FROM OSIZWEN STREET TURN L RETURN: SAME RESTRICTION: N B. FROM OSIZWI INTO KIRKLAND RETURN: SAME RESTRICTION: N C. FROM OSIZWI RIGHT INTO HAF	EFT INTO KIRKLANDS STREET, TURN INTO VOORTREKKE AS FORWARD ROUTE IO RESTRICTION TO AND FROM ENI SECTION C, D & F PASS MAKHANYA EMAFOUR, JAKKA STREET, TURN RIGHT INTO VOORTREKKER STREET INTO AS FORWARD ROUTE IO RESTRICTION TO AND FROM.	R STREET ALSPAN AN D NEWCAS DLO, ESIMB	ID JOIN P483 TURN N11, TURN RIGHT INTO ALLEN STREET LEFT TLE TAXI RANK. OMVINI, XOLANI TOWARDS EMPOMPINI AND JOIN P483, TURN
	RETURN: SAME AS FORWARD ROUTE RESTRICTION TO AND FROM D.FROM OSIZWENI SECTION C,D &F PASS KHUZANI, MANZANA , AND JOIN P483,TURN RIGHT INTO ASIPHEPE ROAD,ALBERT WESSELS ROAD,TURN RIGHT INTO HARDWICK STREET,LEFT INTO MURCHISON STREET,TURN RIGHT INTO VOORTREKKER STREET INTO NEWCASTLE TAXI RANK. RETURN: SAME AS FORWARD ROUTE RESTRICTION: NO RESTRICTION TO AND FROM E. FROM MNDOZO VIA DICKS, JOIN P483, TURN RIGHT INTO ASIPHEPHE ROAD, INTO ALBERT WESSELS STREET, TURN RIGHT INTO FARRADAY STREET, RIGHT INTO HARDWICK STREET, LEFT INTO MURCHISON STREET, TURN RIGHT INTO VOORTREKKER STREET INTO NEWCASTLE TAXI RANK RETURN: SAME AS FORWARD ROUTE RESTRICTION: NO RESTRICTION TO AND FROM			
12.5	FROM NEWCAST P354T,INTO N11- RIGHT INTO ERM	4, PASS CHARLESTOWN, PASS VOLKRUST, PASS AMERS IELO TAXI RANK		KIRKLAND STREET, TURN LEFT INTO ALLEN STREET, INTO R WITH N11 ROAD TO ERMELO WITH KERK STREET AND TURN
12.6	220280202028000047497 - NEWCASTLE TO JOHANNESBURG FROM NEWCASTLE TAXI RANK, JOIN VOORTREKKER STREET, LEFT TO KIRKLAND STREET, TURN LEFT TO ALLEN STREET, TURN LEFT TO N11 TO R23 UNTIL PIENAAR STREET, TURN LEFT TO ALLEN STREET, TURN LEFT TO N11 TO R23 UNTIL PIENAAR STREET IN VOLKRUST TURN LEFT INTO R23, PASS GREYLINGSTRAD, BALFOUR, TURN RIGHT INTO N3, TURN INTO M2, OFF TO HARROW, INTO ANDERSON, TURN RIGHT TO RISSIK STREET, TURN RIGHT TO DEVILLIERS, TURN LEFT INTO WANDERERS, INTO PARK CITY RANK. RETURN JOUNEY DEPART FROM ARK CITY RANK, DEVILLIERS STREET, TURN LEFT HARRISON STREET, TURN RIGHT INTO COMMISSIONER STREET, TURN LEFT INTO SIMMOND STREET, INTO M2 EAST INTO N3 AND THEN CONTINUE WITH SAME ROUTE.			
12.7	2202BQ2202BQ0 FROM NEWCAST TURN RIGHT TO	0047499 - NEWCASTLE TO PAULPIETERSBURG TLE TAXI RANK JOIN VOORTREKKER STREET TURN LEFT	INTO MAR	CHISON STREET RIGHT INTO ALLEN STREET, TURN LEFT INTO N11 OWARDS STILL WATER, FROM STILL WATER TURN LEFT INTO

		<b>transport</b> Department: Transport Province of KwaZulu-Natal	GAZETTE LGKZNG47-2023-FEB REGION: ALL
12.8	(A) FROM OSIZM TURN OFF MNDG CITY EMADALEM RETURN AS SAN RESTRICTION: N (B) FROM OSIZM EITHER WHITE ( RETURN: SAME RESTRICTION: N (C) FROM OSIZM TURN OFF MNDG RETURN: SAME RESTRICTION: N (D)FROM OSIZM AREA,KWACCLE RETURN: SAME	DZO SCHOOL KHUMALO STAND, ESITE II TO UTRECHT TAXI RANK. IE AS FORWARD ROUTE. IO RESTRICTION TO AND FROM. IZNI SECTION VIA MAKHANYA,EMA FOI ZITY OR EMADELENI UNTIL UTRECHT T AS FORWARD ROUTE. IO RESTRICTION TO AND FROM. IVENI C, D & E VIA TOP RANK,EMATHANC DZO BUS STOP TO MADELENI UNTIL UT AS FORWARD ROUTE. IO RESTRICTION TO AND FROM.	WARDS EMPOMPINI JOIN P483 ROAD VIA KUBEKA STAND ESHLAHLENI JACKALASPAN, DICKS SHINI, RAUTMANS DAIRY STOP, ZIMBUTHU AREA STOP, KWACELE STOP VIA EITHER WHITE JR P483 ROAD VIA ENYONINI STOP,EMASANGWENI STOP DICKS BUS STOP,ZIMBUTB AREA VIA AXI RANK. GINI,EMAROMENI ESITOLO ESIBOMVU XOLANI TOWARDS EMPOMPINI VIA P483 ROAD TO DICK 'RECHT TAXI RANK.
12.9	FROM NEWCAS ALLEN STREET, PASS VUKUZAK	TURN LEFT TO N11, PASS CHARLESTO HE TOWNSHIP INTO VAN REBECK STRI	: ET, TURN RIGHT TO VOORTRKKER STREET, TURN LEFT TO KIRKLAND STREET,TURN LEFT TO IRM, INTO LANGSNEK STREET AT VOLKRUST, TURN RIGHT AT DE KOCK STREET INTO R543, EET AT WAKKERSTROOM, TURN LEFT TO KRUGER STREET INTO R543, PASS DURKERS DORP RIGHT TO ZUIDEND STREET, TURN LEFT INTO WESTEND STREET, INTO PIET RETIEF TAXI RANK.
12.10	FROM NEWCAS	0047504 - NEWCASTLE TO DURBAN ILE TAXI RANK VOORTREKKER STREE OIRIVER, PIETERMARITZBURG DROP P	T TURN TO KIRKLAND STREET, TURN TO ALLEN STREET TURN TO N11, BYPASS LADYSMITH, ASSENGER AT PINETOWN.
12.11	FROM TAXI RAN		I TO ALLEN STREET TO N11, BYPASS DANHAUSER TO DUNDEE TAXI RANK AND RETURN. NO CKING UP OR DROPPING OFF EN ROUTE ON RETURN JOURNEY.
12.12	FROM TAXI RAN		ALLEN STREET TO N11,TO LADYSMITH TAXI RANK AND RETURN WITH PASSENGER VIA SAME RNEY, NO PICKING UP OR DROPING OFF EN ROUTE ON RETURN JOURNEY.
12.13	FROM SIZWE TA VOLKRUS UNTIL SPRINGS INTO S EN ROUTE ON F	PIENAAR STREET, THEN LEFT INTO R	KKER STREET, TURN LEFT INTO KIRKLAND STREET LEFT INTO ALLEN STREET INTO N11 R23 23 AGAIN PASSING GREYLINGSTAD, TURN RIGHT INTO R51 PASSING BALFOUR NIGEL UP TO INCE TAXI AT MODEL TRANSFER CENTRE AND RETURN ON THE SAME ROUTE.NO PICKING UP URN JOURNEY.
12.14	FROM NEWCAS UNTIL PIENAAR GREYLINGSTRA DEVILLIERS,TUF RETURN: FROM	STREET, TURN LEFT TO ALLEN STREET D,BALFOUR, TURN RIGHT INTO N3, TUR IN LEFT INTO WANDERERS, INTO PARK PARK CITY RANK, DEVILLIERS STREET	IREET,LEFT TO KIRKLAND STREET,TURN LEFT TO ALLEN STREET,TURN LEFT TO N11 TO R23 ,TURN LEFTTO N11 TO R23 UNTIL PIENAAR STREET IN VOLKRUST TURN LEFT INTO R23,PASS N INTO M2,OFF TO HARROW,INTO ANDERSON,TURN RIGHT TO RISSIK STREET,TURN RIGHT TO

5		transport		GAZETTE	
Z		Transport Province of KwaZulu-Natal		REGION: ALL	
1)	Application Nur	nber: APP0151125	2)	Gazette Number: LGKZNG47-2023-FEB	
3)	Applicant: DC T ID NO. 8102255 Association: KL		4)	Applicant Address: NO.6 MULCOM ROAD HOSPITAL PARK LADYSMITH 3370	
5)	Existing Licenc ID NO. NOT APP	e Holder: NOT APPLICABLE PLICABLE	6)	Existing Licence Holder Address: NOT APPLICABLE	
7)		tion: NEW OPERATING LICENCE	8)	Operating Licence Number: NOTAVAILABLE	
9)	Vehicle Type: M		10)	1 X 15 (SEATED) + 0 (STANDING)	
11)	Region: UTHUK				
12.1	FROM LYELL ST PROCEED ALON STREET, ALONO INTO HIGH STRI R74, TURN RIGH STREET TAXI R	IG R616, TURN LEFT INTO R74, TURN LEFT INTO KII & WEST STREET, TURN LEFT INTO APPROVED TAXI EET, TURN RIGHT INTO SHAWATT STREET, TURN F IT INTO R616, PROCEED ALONG R616, TURN LEFT I ANK	NGSWAY STREET, I RANK IN BERGVI RIGHT INTO SOUTH	REET, TURN LEFT INTO N11, ALONG N11, TURN RIGHT INTO R616, , TURN RIGHT INTO SOUTH STREET, TURN LEFT INTO WEST LLE OUTBOUND: FROM APPROVED TAXI RANK IN BERGVILLE, 4 STREET, TURN LEFT INTO KINGSWAY STREET, TURN RIGHT INTO LEFT INTO N11, INTO LYELL STREET, TURN RIGHT INTO LYELL	
12.2	2100BF2100F51	0051118 - LADYSMITH TO NEWCASTLE.			
	INBOUND.				
	ROAD TURN INT		ONG NEWCASTLE	L STREET, TURN LEFT INTO CRAWSHAW ROAD, CRAWSHAW ROAD N11 AND TURN LEFT INTO ATTEN STREET AND TURN INTO	
	OUTBOUND.				
	NEWCASTLE RO AND DROP AND	DAD N11. PROCEED ALONG NEWCASTLE ROAD N11 TURN RIGHT INTO ALFRED STREET AND TURN LEI	I TURN RIGHT INT FT INTO CRAWSH	ND STREET, TURN RIGHT INTO ATTEN STREET, TURN RIGHT INTO O THOMPSON ROAD ALONG THOMPSON ROAD INTO ILLING ROAD AW ROAD INTO LYELL STREET TAXI RANK.	
12.3	2100BF2202EV10051116 - LADYSMITH/EMNAMBITHI TO WINTERTON FROM LYELL STREET TAXI RANK TURN LEFT INTO QUEEN STREET, TURN LEFT INTO LYELL STREET, TURN LEFT INTO N11 AND PROCEED ALONG N11, TURN RIGHT INTO R616 PROCEED ALONG R616 TURN LEFT INTO WINTERTON ROAD R616 PROCEED AND TURN LEFT INTO R74 AND TURN RIGHT INTO WINTERTON TAXI RANK.				
	TURN LEFT INT	D N11 AND PROCEED ALONG N11 AND TURN INTO I		EED ALONG R600 TURN RIGHT INTO R616 TURN LEFT INTO R103 ITIL THE TAXI RANK.	
12.4	2100BF2207BP1	0051119 - LADYSMITH TO DUNDEE.			
	INBOUND.				
	FROM LYELL STREET TAXI RANK TURN LEFT INTO QUEEN STREET, TURN INTO LYELL STREET, TURN INTO CRAWSHAW ROAD INTO NEWCASTLE ROAD N11 PROCEED ALONG NEWCASTLE ROAD N11 AND TURN RIGHT INTO R602 ROAD ELANDSLAAGTE ALONG R602 ROAD TURN RIGHT INTO R614 AND TURN RIGHT INTO R68 KARILANDMAN STREET, TURN LEFT INTO VICTORIA STREET, TURN LEFT INTO SMITH STREET AND PROCEED ALONG SMITH STREET AND TURN LEFT INTO DUNDEE TAXI RANK.				
	OUTBOUND.				
	FROM DUNDEE TAXI RANK TURN RIGHT INTO SMITH STREET, TURN INTO SMITH STREET, AND RIGHT INTO VICTORIA STREET R68. VICTORIA STREET R68 TURN RIGHT INTO KARILANDMAN STREET R68 TURN LEFT INTO R614 AND PROCEED ALONG R614 TURN LEFT INTO R602. TURN LEFT INTO NEWCASTLE ROAD N11 AND PROCEED ALONG NEWCASTLE ROAD N11 TURN LEFT INTO THOMPSON ROAD. FROM THOMPSON ROAD TURN INTO ILLING ROAD AND DROP OFF AND TURN RIGHT INTO ALFRED STREET PROCEED ALONG ALFRED STREET AND TURN LEFT INTO CRAWSHAW ROAD INTO LYELL TAXI. RANK.				
12.5		0051120 - LADYSMITH TO DURBAN			
	INBOUND: FROM LYELL STREET TAXI RANK TURN LEFT INTO QUEEN STREET, TURN INTO LYELL STREET, TURN INTO N11 AND INTO R103 AND PROCEED ALONG R103 TURN LEFT INTO N3 AND PROCEED ALONG AND TURN LEFT INTO PINETOWN OLD MAIN ROAD, TURN INTO CROMPTON ROAD AND DROP OFF ALONG CROMPTON ROAD BACK INTO N3 PROCEED ALONG N3 INTO OLD DUTCH ROAD TURN INTO ALICE STREET TURN LEFT INTO UMNGENI ROAD AND PROCEED AND TURN LEFT INTO OSBORNE STREET TAXI RANK. OUTBOUND: FROM OSBORNE STREET TAXI RANK TURN LEFT INTO FIRST AVENUE AND JOIN EPSOME ROAD INTO UMNGENI ROAD AND TURN RIGHT INTO				
	LEOPOLD STRE	ET, JOIN N3 AND PROCEED ALONG N3 AND TURN F			
12.6	2202DH2202EN1	0051257 - LADYSMITH TO ESTCOURT.			
		REET TAXI RANK, TURN LEFT INTO QUEEN STREE ET, TURN LEFT INTO ESTCOURT TAXI RANK.	T, TURN LEFT INT(	D LYELL STREET, TURN LEFT INTO R103, PROCEED R103 INTO	
	OUTBOUND.				
		RT TAXI RANK, TURN LEFT INTO ALEXANDRA STRE INTO LYELL STREET, ALONG LYELL STREET, AND		TO HARDING STREET, INTO R103, PROCEED ALONG R103, TURN LYELL STREET.	

9)       Vehicle Type: MINIBUS       10)       1 X 15 (SEATED) + 0         11)       Region: UTHUKELA       10)       1 X 15 (SEATED) + 0         12.1       2100BF21001910051115 - LADYSMITH TO BERGVILLE INBOUND: FROM LYELL STREET TAXI RANK, TURN LEFT INTO LYELL STREET, ALONG LYELL STREET, TURN LEFT INTO PROCEED ALONG WEST STREET, TURN LEFT INTO APPROVED TAXI RANK IN BERGVILLE OUTBOUND: FROM INTO HIGH STREET, TURN RIGHT INTO SHAWATT STREET, TURN RIGHT INTO SOUTH STREET, TURN LEFT INTO APPROVED TAXI RANK IN BERGVILLE OUTBOUND: FROM INTO HIGH STREET, TURN RIGHT INTO SHAWATT STREET, TURN RIGHT INTO SOUTH STREET, TURN LEFT INTO R74, TURN RIGHT INTO R616, PROCEED ALONG R616, TURN LEFT INTO R103, TURN LEFT INTO N11, INTO LYE STREET TAXI RANK         12.2       2100BF2100F510051118 - LADYSMITH TO NEWCASTLE. INBOUND. FROM LYELL STREET TAXI RANK TURN LEFT INTO QUEEN STREET, TURN INTO LYELL STREET, TURN LEFT IN ROAD TURN INTO NEWCASTLE ROAD INTO N11 AND PROCEED ALONG NEWCASTLE ROAD N11 AND TURN LEFT	KZNG47-2023-FEB GION: ALL				
<ul> <li>ID NO. 3612185168084</li> <li>PO BOX 704</li> <li>Association: KLIPRIVER TAXI ASSOCIATION</li> <li>Existing Licence Holder: NOT APPLICABLE</li> <li>ID NO. NOT APPLICABLE</li> <li>For application: NEW OPERATING LICENCE</li> <li>Operating Licence Not APPLICABLE</li> <li>Vehicle Type: MINIBUS</li> <li>10)</li> <li>1 X 15 (SEATED) + 0</li> <li>Region: UTHUKELA</li> <li>2100BF21001910051115 - LADYSMITH TO BERGVILLE INBOUND: FROM LYELL STREET TAXI RANK, TURN LEFT INTO LYELL STREET, ALONG LYELL STREET, TURN LEFT INTO SOU'S STREET, ALONG WEST STREET, TURN LEFT INTO RAWATT STREET, TURN RIGHT INTO SOU'S STREET, TURN RIGHT INTO SHAWATT STREET, TURN RIGHT INTO SOUTH STREET, TURN LEFT INTO STREET, TAXI RANK</li> <li>2100BF2100F510051118 - LADYSMITH TO NEWCASTLE.</li> <li>INBOUND.</li> <li>FROM LYELL STREET TAXI RANK TURN LEFT INTO QUEEN STREET, TURN INTO LYELL STREET, TURN LEFT INTO R103, TURN LEFT INTO N11, INTO LYEL</li> </ul>	KZNG47-2023-FEB				
5)       Existing Licence Holder: NOT APPLICABLE ID NO. NOT APPLICABLE       6)       Existing Licence Hol NOT APPLICABLE         7)       Type of application: NEW OPERATING LICENCE       8)       Operating Licence N         9)       Vehicle Type: MINIBUS       10)       1 X 15 (SEATED) + 0         11)       Region: UTHUKELA       10)       1 X 15 (SEATED) + 0         12.1       2100BF21001910051115 - LADYSMITH TO BERGVILLE INBOUND: FROM LYELL STREET TAXI RANK, TURN LEFT INTO LYELL STREET, ALONG LYELL STREET, TURN LEFT INTO PROCEED ALONG R616, TURN LEFT INTO APPROVED TAXI RANK IN BERGVILLE OUTBOUND: FROM INTO HIGH STREET, TURN RIGHT INTO SHAWATT STREET, TURN RIGHT INTO SOUTH STREET TAXI RANK         12.2       2100BF2100F510051118 - LADYSMITH TO NEWCASTLE.       INTO N11, INTO R616, PROCEED ALONG R616, TURN LEFT INTO R103, TURN LEFT INTO N11, INTO LYEL STREET TAXI RANK         12.2       2100BF2100F510051118 - LADYSMITH TO NEWCASTLE.       INBOUND.         FROM LYELL STREET TAXI RANK TURN LEFT INTO QUEEN STREET, TURN INTO LYELL STREET, TURN LEFT IN ROAD TURN INTO NEWCASTLE ROAD INTO N11 AND PROCEED ALONG NEWCASTLE ROAD N11 AND TURN LEFT INTO ROAD TURN INTO NEWCASTLE ROAD INTO N11 AND PROCEED ALONG NEWCASTLE ROAD N11 AND TURN LEFT INTO					
9)       Vehicle Type: MINIBUS       10)       1 X 15 (SEATED) + 0         11)       Region: UTHUKELA       10)       1 X 15 (SEATED) + 0         12.1       2100BF21001910051115 - LADYSMITH TO BERGVILLE INBOUND: FROM LYELL STREET TAXI RANK, TURN LEFT INTO LYELL STREET, ALONG LYELL STREET, TURN LEFT INTO PROCEED ALONG WEST STREET, TURN LEFT INTO APPROVED TAXI RANK IN BERGVILLE OUTBOUND: FROM INTO HIGH STREET, TURN RIGHT INTO SHAWATT STREET, TURN RIGHT INTO SOUTH STREET, TURN LEFT INTO R74, TURN RIGHT INTO R616, PROCEED ALONG R616, TURN LEFT INTO R103, TURN LEFT INTO N11, INTO LYEL STREET TAXI RANK         12.2       2100BF2100F510051118 - LADYSMITH TO NEWCASTLE. INBOUND. FROM LYELL STREET TAXI RANK TURN LEFT INTO QUEEN STREET, TURN INTO LYELL STREET, TURN LEFT IN ROAD TURN INTO NEWCASTLE ROAD INTO N11 AND PROCEED ALONG NEWCASTLE ROAD N11 AND TURN LEFT	der Address:				
11)       Region: UTHUKELA         12.1       2100BF21001910051115 - LADYSMITH TO BERGVILLE INBOUND: FROM LYELL STREET TAXI RANK, TURN LEFT INTO LYELL STREET, ALONG LYELL STREET, TURN LEFT INTO PROCEED ALONG WEST STREET, TURN LEFT INTO APPROVED TAXI RANK IN BERGVILLE OUTBOUND: FROM INTO HIGH STREET, TURN RIGHT INTO SHAWATT STREET, TURN RIGHT INTO SOUTH STREET, TURN RIGHT INTO R616, PROCEED ALONG R616, TURN LEFT INTO R103, TURN LEFT INTO N11, INTO LYE STREET TAXI RANK         12.2       2100BF2100F510051118 - LADYSMITH TO NEWCASTLE. INBOUND.         FROM LYELL STREET TAXI RANK TURN LEFT INTO QUEEN STREET, TURN INTO LYELL STREET, TURN LEFT INTO ROAD TURN INTO NEWCASTLE ROAD INTO N11 AND PROCEED ALONG NEWCASTLE ROAD N11 AND TURN LEFT	umber: NOTAVAILABLE				
<ul> <li>12.1 2100BF21001910051115 - LADYSMITH TO BERGVILLE INBOUND: FROM LYELL STREET TAXI RANK, TURN LEFT INTO LYELL STREET, ALONG LYELL STREET, TURN LEFT INTO PROCEED ALONG R616, TURN LEFT INTO APPROVED TAXI RANK IN BERGVILLE OUTBOUND: FROM A INTO HIGH STREET, ALONG WEST STREET, TURN RIGHT INTO SAU STREET, ALONG WEST STREET, TURN LEFT INTO APPROVED TAXI RANK IN BERGVILLE OUTBOUND: FROM A INTO HIGH STREET, TURN RIGHT INTO SHAWATT STREET, TURN RIGHT INTO SOUTH STREET, TURN RIGHT INTO R616, PROCEED ALONG R616, TURN LEFT INTO R103, TURN LEFT INTO N11, INTO LYE STREET TAXI RANK</li> <li>12.2 2100BF2100F510051118 - LADYSMITH TO NEWCASTLE. INBOUND.</li> <li>FROM LYELL STREET TAXI RANK TURN LEFT INTO QUEEN STREET, TURN INTO LYELL STREET, TURN LEFT IN ROAD TURN INTO NEWCASTLE ROAD INTO N11 AND PROCEED ALONG NEWCASTLE ROAD N11 AND TURN LEFT INTO ROAD TURN INTO NEWCASTLE ROAD INTO N11 AND PROCEED ALONG NEWCASTLE ROAD N11 AND TURN LEFT INTO</li> </ul>	(STANDING)				
FROM LYELL STREET TAXI RANK, TURN LEFT INTO LYELL STREET, ALONG LYELL STREET, TURN LEFT INTO PROCEED ALONG R616, TURN LEFT INTO R74, TURN LEFT INTO KINGSWAY STREET, TURN RIGHT INTO SOU'S STREET, ALONG WEST STREET, TURN LEFT INTO APPROVED TAXI RANK IN BERGVILLE OUTBOUND: FROM A INTO HIGH STREET, TURN RIGHT INTO SHAWATT STREET, TURN RIGHT INTO SOUTH STREET, TURN LEFT INTO R74, TURN RIGHT INTO R616, PROCEED ALONG R616, TURN LEFT INTO R103, TURN LEFT INTO N11, INTO LYES STREET TAXI RANK         12.2       2100BF2100F510051118 - LADYSMITH TO NEWCASTLE.         INBOUND.       FROM LYELL STREET TAXI RANK TURN LEFT INTO QUEEN STREET, TURN INTO LYELL STREET, TURN LEFT INTO R11, INTO LYEL STREET, TURN LEFT INTO R010, INTO NEWCASTLE R0AD INTO N11 AND PROCEED ALONG R616, TURN INTO LYELL STREET, TURN LEFT INTO R111 AND PROCEED ALONG R010, INTO NEWCASTLE R0AD N11 AND TURN LEFT INTO R11 AND TURN LEFT INTO R11, INTO LYELL STREET, TURN LEFT INTO R11, INTO LYELL STREET, TURN LEFT INTO R11, INTO LYELL STREET, TURN LEFT INTO R11, INTO LYELL STREET, TURN LEFT INTO R11 AND PROCEED ALONG R010, INTO LYELL STREET, TURN LEFT INTO R11, INTO LYELL STREET, TURN LEFT INTO R11, INTO LYELL STREET, TURN LEFT INTO R11, INTO LYELL STREET, TURN LEFT INTO R11, INTO R11, INTO R11, INTO R11, INTO R11, INTO R11, INTO R11, INTO R11, INTO R11, INTO R11, INTO R11, INTO R11, INTO R11, INTO R11, INTO R11, INTO R11, INTO R11, INTO R11, INTO R11, INTO R11, INTO R11, INTO R11, INTO R11, INTO R11, INTO R11, INTO R11, INTO R11, INTO R11, INTO R11, INTO R11, INTO R11, INTO R11, INTO R11, INTO R11, INTO R11, INTO R11, INTO R11, INTO R11, INTO R11, INTO R11, INTO R11, INTO R11, INTO R11, INTO R11, INTO R11, INTO R11, INTO R11, INTO R11, INTO R11, INTO R11, INTO R11, INTO R11, INTO R11, INTO R11, INTO R11, INTO R11, INTO R11, INTO R11, INTO R11, INTO R11, INTO R11, INTO R11, INTO R11, INTO R11, INTO R11, INTO R11, INTO R11, INTO R11, INTO R11, INTO R11, INTO R11, I					
INBOUND. FROM LYELL STREET TAXI RANK TURN LEFT INTO QUEEN STREET, TURN INTO LYELL STREET, TURN LEFT II ROAD TURN INTO NEWCASTLE ROAD INTO N11 AND PROCEED ALONG NEWCASTLE ROAD N11 AND TURN LE	FROM LYELL STREET TAXI RANK, TURN LEFT INTO LYELL STREET, ALONG LYELL STREET, TURN LEFT INTO N11, ALONG N11, TURN RIGHT INTO R616, PROCEED ALONG R616, TURN LEFT INTO R74, TURN LEFT INTO KINGSWAY STREET, TURN RIGHT INTO SOUTH STREET, TURN LEFT INTO WEST STREET, ALONG WEST STREET, TURN LEFT INTO APPROVED TAXI RANK IN BERGVILLE OUTBOUND: FROM APPROVED TAXI RANK IN BERGVILLE, INTO HIGH STREET, TURN RIGHT INTO SHAWATT STREET, TURN RIGHT INTO SOUTH STREET, TURN LEFT INTO KINGSWAY STREET, TURN RIGHT INTO R74, TURN RIGHT INTO R616, PROCEED ALONG R616, TURN LEFT INTO R103, TURN LEFT INTO N11, INTO LYELL STREET, TURN RIGHT INTO LYELL				
FROM LYELL STREET TAXI RANK TURN LEFT INTO QUEEN STREET, TURN INTO LYELL STREET, TURN LEFT II ROAD TURN INTO NEWCASTLE ROAD INTO N11 AND PROCEED ALONG NEWCASTLE ROAD N11 AND TURN LE					
LIZIDIZI AND OTDEET TUDN DIQUT INTO NEWCAOTLE DANIZ INTO TEDMINUO OTDEE					
KIRKLAND STREET TURN RIGHT INTO NEWCASTLE RANK INTO TERMINUS STREE.					
FROM NEWCASTLE TAXI RANK IN TERMINUS STREET AND TURN LEFT INTO KIRKLAND STREET, TURN RIGHT NEWCASTLE ROAD N11. PROCEED ALONG NEWCASTLE ROAD N11 TURN RIGHT INTO THOMPSON ROAD ALC AND DROP AND TURN RIGHT INTO ALFRED STREET AND TURN LEFT INTO CRAWSHAW ROAD INTO LYELL ST	ING THOMPSON ROAD INTO ILLING ROAD				
12.3 2100BF2202C710051117 - LADYSMITH TO GREYTOWN.					
INBOUND.					
FROM LYELL STREET TAXI RANK TURN LEFT INTO QUEEN STREET, TURN INTO LYELL STREET, TURN LEFT II INTO R103 AND TURN LEFT INTO R74 INTO MUDEN ROAD AND TURN RIGHT INTO BELL STREET, TURN INTO U					
OUTBOUND.					
FROM UMHLANGENI TAXI RANK TURN RIGHT INTO BELL STREET, TURN LEFT INTO MUDEN ROAD AND PROC INTO R74 TURN RIGHT INTO R103 PROCEED ALONG R103 AND TURN LEFT INTO N11 AND PROCEED ALONG R RANK.					
12.4 2100BF2202EN10051111 - LYELL STREET TO ESTCOURT INBOUND. FROM LYELL STREET TAXI RANK, TURN LEFT INTO QUEEN STREET, TURN LEFT INTO LYELL STREET, TURN I HARDING STREET, TURN LEFT INTO ESTCOURT TAXI RANK.	LEFT INTO R103, PROCEED R103 INTO				
OUTBOUND. FROM ESTCOURT TAXI RANK, TURN LEFT INTO ALEXANDRA STREET, TURN LEFT INTO HARDING STREET, IN LEFT INTO N11, INTO LYELL STREET, ALONG LYELL STREET, AND TURN RIGHT INTO LYELL STREET TAXI RAI					
12.5 2100BF2202EV10051116 - LADYSMITH/EMNAMBITHI TO WINTERTON FROM LYELL STREET TAXI RANK TURN LEFT INTO QUEEN STREET, TURN LEFT INTO LYELL STREET, TURN L TURN RIGHT INTO R616 PROCEED ALONG R616 TURN LEFT INTO WINTERTON ROAD R616 PROCEED AND TO INTO WINTERTON TAXI RANK.					
OUTBOUND: FROM WINTERTON TAXI RANK TURN LEFT INTO R74, TURN RIGHT INTO R600 PROCEED ALONG R600 TURN F TURN LEFT INTO N11 AND PROCEED ALONG N11 AND TURN INTO LYELL STREET UNTIL THE TAXI RANK.	RIGHT INTO R616 TURN LEFT INTO R103				
12.6 2100BF2207BP10051119 - LADYSMITH TO DUNDEE.					
INBOUND.					
FROM LYELL STREET TAXI RANK TURN LEFT INTO QUEEN STREET, TURN INTO LYELL STREET, TURN INTO CRAWSHAW ROAD INTO NEWCASTLE ROAD N11 PROCEED ALONG NEWCASTLE ROAD N11 AND TURN RIGHT INTO R602 ROAD ELANDSLAAGTE ALONG R602 ROAD TURN RIGHT INTO R614 AND TURN RIGHT INTO R68 KARILANDMAN STREET, TURN LEFT INTO VICTORIA STREET, TURN LEFT INTO SMITH STREET AND PROCEED ALONG SMITH STREET AND TURN LEFT INTO DUNDEE TAXI RANK.					
OUTBOUND.					
R68 TURN RIGHT INTO KARILANDMAN STREET R68 TURN LEFT INTO R614 AND PROCEED ALONG R614 TURN	OUTBOUND. FROM DUNDEE TAXI RANK TURN RIGHT INTO SMITH STREET, TURN INTO SMITH STREET, AND RIGHT INTO VICTORIA STREET R68. VICTORIA STREET R68 TURN RIGHT INTO KARILANDMAN STREET R68 TURN LEFT INTO R614 AND PROCEED ALONG R614 TURN LEFT INTO R602. TURN LEFT INTO NEWCASTLE ROAD N11 AND PROCEED ALONG NEWCASTLE ROAD N11 TURN LEFT INTO THOMPSON ROAD. FROM THOMPSON ROAD TURN INTO				

		<b>transport</b> Department: Transport Province of KwaZulu-Natal	GAZETTE LGKZNG47-2023-FEB REGION: ALL
12.7	INBOUND: FROM LYELL ST R103 TURN LEFT ALONG CROMPT AND PROCEED / OUTBOUND: FROM OSBORNE	T INTO N3 AND PROCEED ALONG AND TURN LEFT IN TON ROAD BACK INTO N3 PROCEED ALONG N3 INTO AND TURN LEFT INTO OSBORNE STREET TAXI RANK.	URN INTO LYELL STREET, TURN INTO N11 AND INTO R103 AND PROCEED ALONG O PINETOWN OLD MAIN ROAD, TURN INTO CROMPTON ROAD AND DROP OFF OLD DUTCH ROAD TURN INTO ALICE STREET TURN LEFT INTO UMNGENI ROAD E AND JOIN EPSOME ROAD INTO UMNGENI ROAD AND TURN RIGHT INTO HT INTO N11 TURN INTO LYELL STREET TAXI RANK.
12.8	INBOUND. FROM APPROVE P333 ROAD, TUF ROAD, TURN LE STREET, TURN L STREET TURN L TURN RIGHT INT OUTBOUND. FROM ILLING RC TURN LEFT INTC	IN RIGHT INTO PIETERS ROAD, TURN LEFT TO HELPT FT INTO NEWCASTLE ROAD AND TURN LEFT INTO TH LEFT INTO CRAWSHAW ROAD INTO LYELL STREET TI EFT INTO MURCHISON STREET OFF LOAD ALONG MI FO LYELL STREET TAXI RANK.	UTHULI STREET TURN RIGHT INTO MOSES MABIDA STREET, TURN LEFT INTO AEKAAR ROAD, DANSKRAAL LOAD AND OFFLOAD, PROCEED TO HELPMEKAAR OMPSON ROAD, ILLING ROAD LOAD AND OFF LOAD, TURN RIGHT INTO ALFRED JRN LEFT INTO LYELL STREET, ALTERNATIVELY, PROCEED ALONG ALFRED JRCHISON AND TURN LEFT INTO KING STEED AND LEFT INTO LYELL STREET AND TURN RIGHT INTO NEWCASTLE ROAD N11, TURN LEFT INTO DRIEFONTEIN ROAD, N LEFT OR RIGHT INTO ESIDAKENI BURFORD TAXI RANK.
12.9	2202DH2202EN1 INBOUND. FROM LYELL ST HARDING STREE OUTBOUND. FROM ESTCOUF	0051257 - LADYSMITH TO ESTCOURT. REET TAXI RANK, TURN LEFT INTO QUEEN STREET, ET, TURN LEFT INTO ESTCOURT TAXI RANK.	TURN LEFT INTO LYELL STREET, TURN LEFT INTO R103, PROCEED R103 INTO , TURN LEFT INTO HARDING STREET, INTO R103, PROCEED ALONG R103, TURN RN RIGHT INTO LYELL STREET.
12.10	FROM APPROVE OFFLOAD ALON ROAD AND PRO TURN LEFT INTO TURN RIGHT INT ALTERNATIVE: FROM ALFRED \$	G D287 AND TURN RIGHT INTO DRIEFONTEIN ROAD / CEED WITH THOMPSON ROAD INTO ILLING ROAD, OF MURCHINSON STREET ALONG MURCHINSON OFFLO TO LYELL STREET TAXI RANK AND RETURN TO ILLING	AWSHAW ROAD INTO LYELL STREET ALONG LYELL STREET TURN LEFT INTO

<b>S</b>		transport		GAZETTE
K		Transport Province of KwaZulu-Natal		REGION: ALL
1)	Application Nun	nber: APP0151132	2)	Gazette Number: LGKZNG47-2023-FEB
3)	Applicant: RM S ID NO. 81031452 Association: MA		4)	Applicant Address: P.O BOX 14193 MADADENI 2951
5)	Existing Licence ID NO. 45011204	e Holder: ME SEBEKO 460087	6)	Existing Licence Holder Address: P.O BOX 14193 MADADENI 2951
7)	Type of applicat	ion: DECEASED TRANSFER	8)	Operating Licence Number: LGKZN0103001082
9)	Vehicle Type: M	INIBUS	10)	1 X 15 (SEATED) + 0 (STANDING)
11)	Region: AMAJU	BA		
12.1	FROM KWAHOFT RIVERSIDE HOU SECTION 1 RANN PROCEED STRA STATION MADAI NEW TOWNSHIF AND TURN RIGH LEFT AT KIRKLA SAME ROUTE TO TEXTILE INDUST RIGHT AT ROBO PROCEED STRA STREET,TURN F	ISING AT FOUR WAY STOP PROCEED STRAIGHT VIA METHO K PROCEED STRAIGHT TURN LEFT AT KWAMAVUSO CORNE IJGHT TURN RIGHT AT EMBONGOLWENI CHURCH, VIA BP GA DENI AT ROBOT TURN RIGHT TO INGAGANE INTERSECTION, AT KEYWAY MOTORS (MASTUKUSA) ROBOT PROCEED STI IT INTO ALLEN STREET TO NEWCASTLE, VIA ARBOR PARK TI ND STREET, TURN RIGHT AT VOORTREKKER STREET PROC D MADADENI TOWNSHIP, TURN RIGHT AT KEYWAY MOTORS FRIES AND HEAVY ENGINEERING INDUSTRY), PROCEED STR IT VIA KARDBRO TESTING STATION, TURN RIGHT ENTER HAI JGHT, TURN RIGHT AT BP GARAGE AND BRADROWS FURTH	RIVERS DIST CH RAGE VI, TURN RI RAIGHT \ OWN HO EED STF ROBOT I AIGHT E ROBOT I AIGHT E RDWICK ERS, INT(	IDE PROCEED STRAIGHT ON ROAD BETWEEN SECTION 3 AND URCH VIA SECTION 1 CLINIC AND TAXI RANK, TURN RIGHT AT E PROCEED STRAIGHT TURN LEFT AT LUTHERAN CHURCH A AMAJUBA DISTRICT OFFICE IKHWEZI SECTION AND VIA SAPS GHT AT THE ROBOT CROSSING INGAGANE RIVER VIA MATUKUSA //A RAILWAY STATION KARBOCHEM, TURN LEFT ENTER ROAD N11 USES, PROCEED ON ALLEN STREET ENTER NEWCASTLE, TURN IAIGHT ACROSS TERMINUS STREET TAXI RANK RETURN WITH INTO ALBERT WESSWLS ROAD VIA EMABHODINI(NEWCASLE NGEN GARAGE VIA FOUR WAY STOP PROCEED STRAIGHT, TURN STREET, TURN LEFT AT KINGS HOTEL INTO HARDING STREET ) ALLEN STREET PROCEED STRAIGHT, TURN LEFT AT KIRKLANDS ;RIMINUS STREET ENTER NEWCASTLE APPROVED TAXI RANK
12.2	2202BR2202BQ00057614 - MADADENI (KWABESTER) TO NEWCASTLE FROM KWABESTER (TURN OFF TO ISCOR), VIA HOSTEL, VIA EGESINI, RIGHT AT ROAD INTERSECTION, RIGHT AT ZENZELE T-JUNCTION (BETWEEN 4 AND 5), VIA WALL TO WALL SHOP, VIA SURGERY, VIA EZINCWADINI, VIA MAZIBUYE TESTING STATION, LEFT OF RIGHT VIA AMAJUBA COLLEGE, VIA MAGISTRATES OFFICE, VIA POLICE STATION, TURN RIGHT AT INGAGANE INTERSECTION AND ROBOT. AT KEYWAY MOORS PROCEED STRAIGHT VIA RAILWAY STATION, VIA KARBOCHEM, TURN LEFT OR ENTER N11 ROAD, TURN RIGHT AT ALLEN STREET, VIA ARBOR PARK, POLICE STATION/NEWCASTLE HIGH SCHOOL, TURN LEFT AT KIRKLAND STREET, TURN RIGHT AT ALLEN STREET PROCEED ACROSS TERMINUS STREET ENTER APPROVED NEWCASTLE TAXI RANK. RETURN WITH SAME ROUTE TO MADADENI TOWNSHIP OR FROM BESTER STOP T-DISJUNCTION (ISCOR PTY LTD), TURN OFF. TURN LEFT AT KIRKLAND STREET, UND RIGHT AT VOORSHIP OR FROM BESTER STOP T-DISJUNCTION (ISCOR PTY LTD), TURN OFF. TURN LEFT AT BANK. RETURN WITH SAME ROUTE TO MADADENI TOWNSHIP OR FROM DESTER STOP T-DISJUNCTION (ISCOR PTY LTD), TURN OFF. TURN LEFT AT ROBOT BEER WHOLESALE, ENTER ROAD BETWEEN SECTION 2 EAST AND SECTION 5 WEST, TURN RIGHT PROCEED ON ROAD, VIA SECTION 5, AMAJUBA COLLEGE, MAGISTRATES OFFICE AND POLICE STATION PROCEED TO INGAGANE T-JUNCTION, TURN RIGHT TO INGAGANE INTERSECTION. AT KEWWAY MOTORS (MATUKUSA) ROBOT PROCEED STRAIGHT VIA RAILWAY STATION KARBOCHEM, TURN LEFT ENTER ROAD 11 AND TURN RIGHT INTO ALLEN STREET TO NEWCASTLE. VIA ARBOR PARK TOWN HOUSES, PROCEED ON ALLEN STREET ENTER NEWCASTLE, TAXI RANK. RETURN WITH SAME ROUTE TO MADADENI TOWNSHIP.			
12.3	FROM N SECTIC CLINIC OR RIGH MUZIKAYISE JUI BREWERY VIA V CENTRE. AT RO INGAGANE ROB ROAD. VIA LIGH LEFT AT KIRKLA	IT. TURN RIGHT ENTER M SECTION. TURN RIGHT AT ROAD II NIOR PRIMARY, TURN RIGHT ENTER L SECTION STRAIGHT T IIRGINIA SUPERMARKET, VIA MADADENI LIGHT INDUSTRIES BOT TURN RIGHT ENTER MAIN ROAD P483 FROM NEWCAST OT CROSS-OVER INGAGANE RIVER TURN LEFT AT KEYWAY T AND TEXTILE INDUSTRIES EMABHODINI TO NEWCASTLE V	NTERSEC URN LEF , VIA BIN LE TO O MOTOR (IA PROT	T ON ROAD BETWEEN SECTION 7 AND SECTION 6 TO MADADENI
12.4	2100F52207J510057625 - NEWCASTLE (MADADENI 6) TO VRYHEID FROM NEWCASTLE TAXI RANK AND FROM MADADENI SECTION 6 TO VRYHEID FROM NEWCASTLE TAXI RANK IN NEWCASTLE PROCEED STRAIGHT ACROSS TERMINUS STREET, INTO VOORTREKKER STREET, TURN LEFT AT KIRKLAND STREET, TURN RIGHT AT ALLAN STREET (MAIN STREET) PROCEED STRAIGHT VIA ARBOR PARK SUBURBS, TURN LEFT ENTER N11 ROAD PROCEED STRAIGHT, TURN RIGHT INTO P483 PROCEED STRAIGHT TURN LEFT AT CAVERN ROBOT TO (PICK UP POINT) SECTION 6 RETURN THE SAME ROAD TO CAVERN ROBOT, TURN LEFT AT ROBOT, ENTER P483 ROAD, VIA OSIZWENI TO UTRECHT, TURN RIGHT AT UTRECHT ROAD INTERSECTION ENTER R34 ROAD PROCEED.			
12.5	FROM NEWCAS	N11, TURN LEFT TO HELPMEKKAR, TURN TO PETERS ROAD	, TURN	LEFT TO KIRKLAND STREET, TURN RIGHT ENTER ALLEN STREET, RIGHT TO COLENSE ROAD, TURN LEFT TO R103, ENTER RT TAXI RANK. RETURN WITH THE SAME ROUTE TO NEWCASTLE.
12.6	FROM NEWCAS			NTER VOORTREKKER STREET TURN LEFT AT KIRKLAND STREET, , TURN LEFT ENTER LADYSMITH APPROVED TAXI RANK RETURN
12.7	2100F522068T10057628 - NEWCASTLE TO PITERMARITZBURG. FROM NEWCASTLE APPROVED TAXI RANK PROCEED ACROSS TERMINUS STREET, ENTER VOORTREKKER STREET, TURN LEFT TO KIRKLAND STREET, TURN RIGHT ENTER ALLEN STREET, TURN LEFT TO N11, TURN LEFT TO HELPMEKKAR ROAD, TURN RIGHT TO PETERS ROAD THROUGH INDUSTRIAL, TURN RIGHT TO COLENSO ROAD, TURN RIGHT TON3, TURN LEFT TO CHURCH STREET, TURN LEFT TO EAST STREET ENTER PIETERMARITZBURG APPROVED TAXI RANK. RETURN WITH THE SAME ROUTE TO NEWCASTLE.			
12.8	FROM NEWCAS KIRKLAND STRE PETERS ROAD, ROAD, TURN RIG SAME ROUTE TO	TURN RIGHT TO COLENSO ROAD, TURN LEFT TO R103, TUR GHT TO MNGENI ROAD ENTER APPROVED DURBAN TAXI RA D NEWCASTLE.	HT, TURN	TURN RIGHT AT VOORTREKKER STREET, TURN LEFT INTO I RIGHT TO N11, TURN LEFT TO HELPMEKKAR, TURN RIGHT TO TO N3, TURN LEFT TO ALICE STREET, TURN LEFT TO ALBERT NER OF UMNGENI ROAD AND OSBORN ROAD. RETURN WITH THE
12.9	FROM MADADE	0057631 - MADADENI TO ALL SECTIONS NI SHOPRITE SHOPPING CENTRE TO ALL SECTIONS WITHIN PRITE SHOPPING CENTRE.	MADADE	ENI TOWNSHIP. PICK AND DROP TO AND FROM AND TURN TO

		transport	CAZETTE
2		transport Department:	GAZETTE LGKZNG47-2023-FEB
		Transport	
100	SAUK SAUK	Province of KwaZulu-Natal	REGION: ALL
12.10	FROM TAXI RAN STREET, PROCE TURN RIGHT INT STRAIGHT VIA A	EED STRAIGHT TURN RIGHT AT DRAKENSB TO AMETHYST ROAD PROCEED STRAIGHT	CASTLE TOWNLANDS VOORTREKKER STREET TURN LEFT INTO KIRKLAND STREET, TURN LEFT INTO ALLEN JRG DRIVE PROCEED STRAIGHT, VIA MONTE VISTA, TURN LEFT INTO AQUAMARINE DRIVE, FURN RIGHT AT DRAKENSBURG DRIVE, TURN LEFT INTO VICTORIA ROAD PROCEED INTRE, TURN RIGHT AT ROBOT INTO ALLEN STREET PICK AND DROP TO AND FROM.
12.11		057639 - NEWCASTLE TO NONGOMA SECTION 6 IN NEWCASTLE TO NONGOMA.	
	UTRECHT, TURN RIVER ENTER R STRAIGHT VIA B ENTER R618 RO	N RIGHT AT UTRECHT ROAD INTERSECTION 33 AND R34 TO VRYHEID PROCEED STRAIG BHEKUZULU TOWNSHIP ENTER R69 ROAD L	AN FARM ROBOT, TURN LEFT ROAD INTERSECTION ENTER P483 ROAD, VIA OSIZWENI TO I ENTER R34 ROAD PROCEED STRAIGHT VIA NHLAZADELO SCHOOL, TURN LEFT AT BLOOD HT AT CROSS ROADS BEFORE REACHING VRYHEID ON REACHING R34 ROAD PROCEED DUWSBURG, PROCEED STRAIGHT VIA DRIEFONTEIN, VIA CORONATION, TURN RIGHT ISPITAL TO NONGOMA TOWN PROCEED STRAIGHT ENTER NONGOMA TAXI RANK, RETURN
12.12	FROM MADADER VOORTREKKER LEFT INTO N11 F INTERSECTION BP GARAGE ON STRAIGHT VIA M BOXER SHOPPI	STREET, TURN LEFT AT KIRKLAND STREET ROAD PROCEED STRAIGHT TURN RIGHT TU ENTER R34 ROAD PROCEED STRAIGHT TU ROAD TO VRYHEID, TURN RIGHT AT CROS IELMOTH, TURN LEFT AT ENKWALINI NDUN NG CENTER ENTER ?A? TAXI RANK EMPAN	FROM NEWCASTLE TAXI RANK PROCEED ACROSS TERMINUS STREET INTO , TURN RIGHT AT ALLEN STREET PROCEED STRAIGHT VIA ARBOR PARK SUBURB, TURN P483 ROAD VIA BLAAUBOSCH OSIZWENI TO UTRECHT, TURN RIGHT AT UTRECHT ROAD RN LEFT AT BLOODRIVER ENTER R33 ROAD AND R34 PROCEED STRAIGHT VIA STILWATER S ROADS BEFORE ENTERING VRYHEID PROCEED ON R34 ROAD VIA VRYHEID PROCEED DULU AREA PROCEED STRAIGHT ON R34 ENTER EMPANGENI MAIN ROAD TURN RIGHT AT GENI, RETURN SAME ROUTE TO MADADENI SECTION 6 NEWCASTLE.
12.13		0057662 - NEWCASTLE TO NORMANDEEN TLE TAXI RANK EXIT WITH TERMINUS STRE	ET TURN LEFT WITH SUTHERLAND STREET TURN RIGHT WITH SCOTT STREET TO
12.14		TH ROAD P39 TO NORMANDIEN PICK AND D 0057663 - NEWCASTLE TO UTRECHT	ROP RETURNING USING SAME ROUTE.
12.14	FROM NEWCAS	TLE TAXI RANK WITH VOORTREKKER STRE	ET TURN LEFT TO 34 KIRKLAND STREET AND TURN LEFT TO 31 ALLEN STREET AND TURN AND TURN LEFT TO UTRECHT INTO APPROVED TAXI RANK AND RETURN BACK USING THE
12.15	2100F521004P10	0057664 - NEWCASTLE TO DUNDEE.	
	STREET, TURN I	RIGHT ENTER ALLEN STREET, PROCEED TU IUTTERNSPRUT TURN LEFT TO DUNDEE EN	DSS TERMINUS STREET, ENTER VOORTREKKER STREET TURN LEFT TO KIRKLAND JRN LEFT TO N11 PROCEED STRAIGHT TURN LEFT TO R621 VIA NDH ENTER PROCEED TER LANDMAN STREET TURN LEFT ENTER DUNDEE APPROVED TAXI RANK RETURN WITH
12.16	FROM MADADER COLLEGE, MAGI KWASBALI TAVE STRAIGHT TO B INGAGANE ROA (MATUKUSA) RO NEWCASTLE IN	ISTRATE OFFICE. OR FROM MADADENI LIBB ERN (BETWEEN 2 AND 3), TURN LEFT METH- P GARAGE, AMAJUBA DISTRICT MUNICIPAI D INTERSECTION. TURN RIGHT AT THE ROI DBOT PROCEED STRAIGHT TO RAILWAY ST. TO ARBOR PARK TOWN HOUSES, PROCEEL ER STREET PROCEED ACROSS TERMINUS	STLE EFT INTO BEER WHOLESALE, TURN RIGHT AT ROBOT, AND PROCEED TO AMAJUBA IARY, TURN RIGHT TO ROAD INTERSECTION BETWEEN SECTION 2 AND 3, TURN LEFT TO DDIST CHURCH, PROCEED TO SECTION 1 CLINIC, KHUZANI SHOPPING CENTRE, PROCEED ITY OFFICE, IKHWEZI SECTION/POLICE STATION, TURN RIGHT AT ROBOT, TURN RIGHT TO SOT CROSSING INGAGANE RIVER TO MATUKUSA NEW TOWNSHIP AT KEYWAY MOTORS ATION KARBOCHEM. TURN LEFT ENTER ROAD N11 AND RIGHT INTO ALLEN STREET TO 0 ON ALLEN STREET ENTER NEWCASTLE. TURN LEFT AT KIRKLAND STREET, TURN RIGHT STREET ENTER APPROVED NEWCASTLE TAXI RANK. RETURN WITH THE SAME ROUTE TO
12.17	FROM MADADER BHEKUKUPHIW/ TO KWASBALI T MUNICIPALITY C ROBOT, ENTER TURN ENTER RI N11, TURN RIGH VOORTREKKER MADADENI TOW	A RESTAURANT, LEFT AT EHASHINI STOP T AVERN, TURN LEFT AT METHODIST CHURC PFICE, INTO IKHWEZI SECTION, TO MADAE ROAD 0483 FROM UTRECHT, OSIZWENI TO GHT ALLEN STREET AT KEYWAY MOTORS I IT AT ALLEN STREET TO NEWCASTLE, PRO STREET, PROCEED ACROSS TERMINUS ST (NSHIP	WCASTLE ENI AMHLOPHE TO ENYOKENI SECTION 3, TURN LEFT VODACOM CONTAINERS TO D'ST JOHN CHURCH, TURN RIGHT TOWARDS SHOPRITE CENTRE, RIGHT AT CLINIC NO.7, H, TO CLINIC NO.1 AT SECTION 1 TO SECTION1, TURN LEFT AT BP GARAGE, TO AMAJUBA ENI POLICE STATION, TURN RIGHT AT ROBOT, RIGHT AT INGAGANE INTERSECTION NEWCASTLE, TURN RIGHT AT KOBOT, RIGHT AT INGAGANE INTERSECTION SERVICE PROCEED STRAIGHT, INTO RAILWAY STATION, KARBOCHEM OFF-RAMP TURN LEFT ENTER CEED ON ALLEN STREET, TURN LEFT AT KIRKLAND STREET, TURN RIGHT AT REET ENTER APPROVED NEWCASTLE TAXI RANK. RETURN WITH SAME ROUTE TO
	ENTER N11, TUP	T SAME AS ABOVE BUT AT KEYWAY MOTO RN RIGHT AT ALLEN STREET TO NEWCASTL	RS PROCEED STRAIGHT, TO RAILWAY STATION, TO KARBOCHEM OFF-RAMP, TURN LEFT E, PROCEED STRAIGHT INTO ARBOR PARK SUBURBS PROCEED ALONG TERMINUS RN SAME ROUTE TO MADADENI TOWNSHIP.
12.18	FROM BREWER' TURN RIGHT AC STRAIGHT, TUR ROAD INTERSEC VIA AMAJUBA TE OFFICE PROCEL VIA RAILWAY ST TOWN HOUSES,	RÒSS ROAD MOYOMUHLE TAXI RANK, TUR N LEFT ZENZELE SHOPPING CENTER AT SE CTION SHORT HOMES. VIA CRIPPLE CENTR ECHNOLOGY CENTRE, LEFT ENTER ROAD F ED STRAIGHT TO INGAGANE RIVER, VIA MA 'ATION, KARBOCHEM, TURN LEFT ENTER R PROCEED ON ALLEN STREET ENTER NEW	IEWCASTLE KWAMSIMANGO), TURN LEFT AT BREWERY, VIA ITHALA INDUSTRIAL SITE AT SECTION 6, N RIGHT AT KWADLAMINI CORNER HOUSE BETWEEN HOSPITAL AND SECTION 6, PROCEED CTION 5, PROCEED BETWEEN SECTION5 AND MADADENI HOSPITAL. TURN RIGHT AT E VIA EDUCATION (OFFICE CIRCUIT OFFICE) ROAD BETWEEN SECTION 5 OPENING VELD, ROM OLD KZT DEPOT, BEER WHOLESALER, VIA AMAJUBA COLLEGE, VIA MAGISTRATE TUKUSA NEW TOWNSHIP, AT KEWAY MOTORS (MATUKUSA) ROBOT PROCEED STRAIGHT DAD N11 AND RETURN RIGHT INTO ALLEN STREET TO NEWCASTLE, VIA ARBOR PARK CASTLE, TURN LEFT AT KIRKLAND STREET, TURN RIGHT AT VOORTREKKER STREET, STLE TAXI RANK. RETURN WITH SAME ROUTE TO MADADENI TOWNSHIP.
12.19	2202BR2202BR0	0057620 - MADADENI (JOBSTOWN / EMASC	NDEZA) TO MADADENI
	PRIMARY SCHO VIA ISCOR HOST PROCEED STRA MASONDEZA. AI CLINIC, TURN RI SECTION 1 TAXI	OL, PROCEED ACROSS THEKU RIVIA MASK TEL (INGQAYI HOSTEL) PROCEED STRAIGH IGHT TURN LEFT SHOPRITE CHECKERS EN LTERNAIVE ROUTE FROM KWAMDLALOSE ( IGHT AT ROAD INTERSECTION PROCEED S RANK VIA EKHUZANI, VIA EMBONGOLWEN ICEED STRAIGHT ENTER MAGISTRATE AND	AD D1335, VIA ZUKA TRUST FARM, TURN LEFT JOBSTOWN SCHOOL AND ISIKHALISEZWE S. RAAL PROCEED STRAIGHT, ENTER SECTION MADADENI, TURN RIGHT AT ISCOR HOSTEL, I TURN LEFT AT EMATSHENI AMHLOPHE, TURN RIGHT AT CORNER HOUSE KWAMDLALOSE TER CHECKERS APPROVED TAXI RANK OFF-LOAD AND RETURN WITH SAME ROUTE TO CORNER HOUSE PROCEED STRAIGHT VIA CHECKERS SHOPPING CENTER, VIA SECTION 3 TRAIGHT VIA KWASIBALI TURN LEFT AT METHODIST CHURCH PROCEED STRAIGHT VIA , VIA BP GARAGE, VIA IKHWEZI SECTION, VIA MADADENI POLICE STATION AT THE ROBOT WELFARE OFFICE PARKING AND LOAD / OFFLOAD. RETURN THE SAME ROUTE TO

J. Contraction		transport		GAZETTE
Sa		Department:		LGKZNG47-2023-FEB
	And State	Transport Province of KwaZulu-Natal		REGION: ALL
12.20	2202BR2202BR0	0057621 - MADADENI TO MADADENI (SIB	HASHA KILBARCHAN)	
		TLE TAXI RANK, TURN LEFT INTO TERMI T AT ALLEN STREET.	NUS STREET, TURN RIGHT AT VOORTREKKER	STREET, TURN LEFT AT KIRKLAND STREET,
/	ALTERNATIVE.			
	HOSPITAL NEW( VILLAGE RETUR INGAGANE ROAI PROCEED STRA	CASTLE PRISON TURN RIGHT INTO ALLE N SAME ROUTE ACROSS N11, LEFT INTO D, TURN LEFT TO KILBARCHEN GOLF CL	N STREET, PROCEED TURN RIGHT INTON11 LA	YENUE RETURN SAME ROUTE TURN LEFT INTO HELEZI STREET VIA OLD POWERSTATION.
/	ALTERNATIVE.			
l l l	STREET, PROCE HOSPITAL STRE ROAD TO MADAI PROCEED STRA	ED STRAIGHT TURN LEFT AT SUTHERL/ ET PROCEED STRAIGHT TURN RIGHT AL DENI, OSIZWENI AND UTRECHT, TURN R IGHT ENTER VEZIBUHLE SETTLEMENT (	SS TERMINUS STREET, TURN LEFT AT VOORTF NND STREET VIA PICK N PAY SHOPPING CENTE LLEN STREET VIA ARBOR PARK SUBURB, TURN IGHT KARBOCHEM VIA KARBOCHEM PROCEED KNOWN AS EMPONGPONGWENI) RETURN WITH N RIGHT TO BALLANGEIGCH AND RETURN AND	ER VIA TECHNIKON SA. TURN LEFT AT I LEFT ENTER N11 TURN RIGHT INTO P483 9 STRAIGHT VIA ROY POINT CEMETERY, H THE SAME ROUTE TO NEWCASTLE
	FROM MADADEM MUNICIPALITY C METHODIST CHI AT KWAMABO'YA CLINIC, AND PR( ZENZELE SHOPP LEFT AT AMAZU UNTRECHT VIA NI STRAIGHT VIA Q RESTAURANT AI POST OFFICE (C VIA LONG HOME DEPOT. ON THE VILAKAZI CORNI	VFFICES. TURN RIGHT AT BP GARAGE PF JRCH. SECTIONS 1 PROCEED STRAIGHT V. VIA EHASHINI STOP. VIA ST HOHN CHU DCEED VIA MADADENI LIBRARY, VIA BEE PING CENTER, TURN RIGHT AND TURN L LU HIGH SCHOOL, TURN RIGHT AT ROAL JRN RIGHT AT MADADENI BREWERY VIA NE MILE STOP, VIA BLAAUBOSCH AREA, HUBIMFUNDO S. P. SCHOOL AND VIA XC ND HLANGANANI SHOPPING CENTRE, PI VISUZWENI) AND S.A.P.S. STATION, TURN I SI HOUSING, TURN RIGHT AT MATSHEKE THIRD ROAD FROM KHUZANI SHOPPINC EN HOUSE, VIA 5 STAR CENTRE AND FIN	STRATE OFFICE, MADADENI TOWNSHIP, TURN I ROCEED STRAIGHT VIA IMBONGOLWENI CHURC IAT FOUR WAY STOP ON ROAD BETWEEN RIVE RICH, TURN RIGHT AT CHECKERS SHOPPING C R WHOLESALE DEPORT, VIA MAZIBUYE TESTI EFT VIA MADADENI HOSPITAL ROAD BETWEEN O INTERSECTION (ROAD BETWEEN SECTION 6, MOYOMUHLE TAXI RANK, TURN LEFT AT THE F TURN RIGHT AT EMPANGENI, TURN LEFT AT THE F TURN RIGHT AT EMPANGENI, TURN LEFT AT THE F TURN RIGHT AT EMPANGENI, TURN LEFT AT THE F TURN RIGHT AT EMPANGENI, TURN LEFT AT THE F TURN RIGHT AT EMPANGENI, TURN LEFT AT THE F TURN RIGHT AT EMPANGENI, TURN LEFT AT THE F TURN RIGHT AT EMPANGENI, TURN LEFT AT THE F TURN RIGHT AT EMPANGENI, TURN SAME AND A ROCEED STRAIGHT, TURN RIGHT AT ROAD INTI LEFT PROCEED STRAIGHT TO TOP TANK, TURN TSHENI SECTION, VIA KWA BOS SHOPPING CE G CENTRE, TURN RIGHT VIA KWAMAKHANYA S E STATION OSIZWENI, AND TURN RIGHT AT X H STORE. EMPOMPINI RETURN SAME ROUTE T	CH, VIA KHUZANI SHOPPING CENTRE VIA ERSIDE HOUSES AND SECTION 3, TURN RIGHT SENTER VIA CLINIC SECTION 3, TURN LEFT AT NG STATION. PROCEED STRAIGHT, AT I SECTION 6 AND MADADENI HOSPITAL, TURN AND SECTION7), VIA MADDDA SHOPPING ROBOT ENTER ROAD TO OSIZWENI AND ER OSIZWENI TOWNSHIP (SOUTH), PROCEED HU STOP. TURN LEFT AT MPHAZIMA ERSECTION VIA OSIZWENI BUSINESS ARE, VIA LEFT KWAMBHOKO (SAND SUPLY DEPORT) ENTRE, AND MASKOPHASINI, TURN LEFT AT HOPPING CENTER, TURN RIGHT AT KWA A. LIQUOR STORE. PROCEED STRAIGHT VIA
12.22	2100F52202BQ00	0057623 - NEWCASTLE TO NEWCASTLE (	IMPONDO/BAHLOKAZI)	
	STREET, VIA PIC PROCEED VIA C CHEMSFORD RC CHEMPSFORD F SAME ROAD R62	IX N PAY SHOPPING CENTRE, PROCEED ALTEX GARAGE (PETROL), VIA RICHVIEV DAD, VIA FARMERS ASSOCIATION AUCTI IOAD, PROCEED STRAIGHT. AT CHEMPS 11 FROM HAIGH SCHOOL VIA CHEMSFOF	T AT TERMINUS STREET, TURN LEFT AT GURTH STRAIGHT VIA CAPRICORNA HOTEL, ENTER B V CIVIC HALL, VIA BABS SCRAP YARD, VIA NCAI ON SALE, TURN RIGHT TO ROAD D502 TO EKUS FORD DAM, TURN RIGHT INTO ROAD R621 TO I D WATER WORKS. RETURN WITH THE SAME R ROUTE TO NEWCASTLE APPROVED TAXI RANI	OUNDARY STREET AT LENOXTON TOWNSHIP, NDU COMBINED SCHOOL, TURN LEFT AT SENI YOUTH DEVELOPMENT CENTRE, ENTER BAHLOKAZI HIGH SCHOOL. RETURN WITH THE IOUTE FROM GIJIMA SCHOOL R621, TURN
l l	FROM APPROVE KIRKLAND STRE INTO P483 ROAE BLOOD RIVER P	ET, TURN RIGHT AT ALLEN STREET PRC ) VIA OSIZWENI TO UTRECHT, TURN RIG ROCEED STRAIGHT ACROSS R33 ROAD	STRAIGHT ACROSS TERMINUS STREET INTO V ICEED STRAIGHT, VIA ARBOR PARK SUBURB. T HT AT UTRECHT ROAD INTERSECTION ENTER ENTER P54 ROAD TO NQUTHU, TURN LEFT AT TO MONDLO TAXI RANK. RETURN SAME ROUTI	URN LEFT ENTER N11 ROAD, TURN RIGHT ROAD R34 ROAD. PROCEED STRAIGHT AT KWAGRACE SHOPPING CENTRE PROCEED
	FROM APPROVE KIRKLAND STRE RIGHT INTO P48	ET, TURN RIGHT AT ALLEN STREET PRO 3 ROAD VIA OSIZWENI ROAD TO UTRECI R CROSSROAD PROCEED ACROSS R33	STRAIGHT ACROSS TERMINUS STREET INTO V CCEED STRAIGHT, VIA ARBOR PARK SUBURB, T HT, TURN RIGHT AT UTRECHT ROAD INTERSEC ROAD ENTER P54 ROAD TO NQUTHU APPROVE	URN LEFT ENTER N11 ROAD THEN TURN CTION ENTER R34 ROAD. PROCEED STRAIGHT
l IIIIIIIIIIIIIIIIIIIIIIIIIIIIIIIIIIII	STRAIGHT, TURI N11 ROAD PROC ROAD PROCEED BP GARAGE PRO	N LEFT AT KIRKLAND STREET, TURN RIG XEED STRAIGHT, TURN RIGHT INTO P483 ) STRAIGHT, TURN LEFT AT BLOOD RIVE	PROCEED STRAIGHT ACROSS TERMINUS STR HT AT ALLEN STREET PROCEED STRAIGHT VI/ VIA OSIZWENI TO UTRECHT, TURN RIGHT AT U R ENTER R33 ROAD AND R34 PROCEED STRAI PAULPIETERSBURG TURN RIGHT AT KRUGER S TO NEWCASTLE.	A ARBOR PARK SUBURB, TURN LEFT ENTER JTRECHT ROAD INTERSECTION ENTER R34 GHT TO VRYHEID, TURN LEFT AT STILWATER
	FROM NEWCAST (MAIN STREET) I OSIZWENI, UTRE INTERSECTION I PROCEED ON R TURN LEFT ENT	PROCEED STRAIGHT TO ARBOR PARK S COHT TURN RIGHT AT UTRECHT ROAD IN ENTER R33 AND R34 PROCEED STRAIGH 34 TO BHEKZULU TOWNSHIP ENTER R69 ER N2 ROAD PROCEED STRAIGHT ENTE	ROSS TERMINUS STREET TURN LEFT AT KIRKL UBURB TURN LEFT ENTER N11 ROAD, PROCEE ITERSECTION ENTER R34 ROAD PROCEED STI IT TO STILWATER BP GARAGE TURN RIGHT AT ROAD TO LOUWSBURG TURN LEFT AT ROAD R PONGOLA TAXI RANK RETURN SAME ROUTE	ED STRAIGHT TURN RIGHT INTO R483 TO RAIGHT TURN LEFT AT BLOODRIVER ROAD CROSS ROAD BEFORE REACHING VRYHEID INTERSECTION ENTER R66 ROAD TO MAGUDU,
F	FROM NQUTHU KAREL LANDMAI	N STREET, JOINING R68 AND PROCEED	), LEFT INTO R33 TO DUNDEE, PASSING THROU ALONG R68, BYPASSING GLENCOE, LEFT INTO TO ILLING ROAD TAXI RANK AND RETURN ALC	ALONG N11-2 TO LADYSMITH. AT THE FIRST



## transport

Department: Transport **Province of KwaZulu-Natal** 

## GAZETTE LGKZNG47-2023-FEB REGION: ALL

12.28 2202BR2100F500057611 - MADADENI TO NEWCASTLE

FROM KWAHOFINA ECANAN SECTION NEW SETTLEMENT HOUSING AND THE RIVERSIDE PROCEED STRAIGHT ON ROAD BETWEEN SECTION 3 AND RIVERSIDE HOUSING AT FOUR WAY STOP PROCEED STRAIGHT VIA METHODIST CHURCH VIA SECTION 1 CLINIC AND TAXI RANK, TURN RIGHT AT SECTION 1 RANK PROCEED STRAIGHT, TURN LEFT AT KWAMAVUSO CORNER HOUSE PROCEED STRAIGHT, TURN LEFT AT LUTHERAN CHURCH PROCEED STRAIGHT, TURN RIGHT EMBONGOLWENI CHURCH, VIA BP GARAGE, VIA AMAJUBA DISTRICT OFFICE IKHWEZI SECTION AND VIA SAPS STATION MADADENI AT ROBOT, TURN RIGHT TO INGAGANE INTERSECTION, TURN RIGHT AT THE ROBOT CROSSING INGAGANE RIVER VIA RAILWAY STATION MATUKUSA NEW TOWNSHIP AT KEYWAY MOTORS (MATUKUSA) ROBOT PROCEED STRAIGHT VIA RAILWAY STATION KARBOCHEM, TURN LEFT ENTER ROAD N11 AND TURN RIGHT INTO ALLEN STREET TO NEWCASTLE, VIA ARBOR PARK TOWN HOUSES, PROCEED NALEN STREET ENTER NEWCASTLE, TURN LEFT AT KIRKLAND STREET, TURN RIGHT AT VOORTREKKER STREET PROCEED STRAIGHT ACROSS TERMINUS STREET TAXI RANK. RETURN WITH THE SAME ROUTE TO MADADENI TOWNSHIP.

OR

TURN RIGHT AT KEYWAY MOTORS ROBOT INTO ALBERT WESSELS ROAD VIA EMABHODINI NEWCASTLE TEXTILE INDUSTRIES AND HEAVY ENGINEERING INDUSTRY. PROCEED STRAIGHT VIA ENGINE GARAGE. VIA FOUR WAY STOP PROCEED STRAIGHT, TURN RIGHT AT ROBOT VIA KARDBRO TESTING STATION, TURN RIGHT ENTER HARDWICK STREET, TURN LEFT AT KINGS HOTEL INTO HARDING STREET PROCEED STRAIGHT, TURN RIGHT AT BP GARAGE AND BRAD LOWS FURNISHERS, INTO ALLEN STREET PROCEED STRAIGHT, TURN LEFT AT KINKLAND STREET, TURN RIGHT INTO VOORTREKKER STREET PROCEED STRAIGHT ACROSS TERMINUS STREET ENTER NEWCASTLE APPROVED TAXI RANK. RETURN WITH SAME ROUTE TO MADADENI TOWNSHIP.

		transport		CAZETTE
2		transport		GAZETTE
Sh		Department: Transport		LGKZNG47-2023-FEB
	State and	Province of KwaZulu-Natal		REGION: ALL
1)	Application Nun	nber: APP0151136	2)	Gazette Number: LGKZNG47-2023-FEB
	Applicant: RM S D NO. 81031452		4)	Applicant Address: P.O BOX 14193
		DADENI TAXI OWNERS ASSOCIATION		MADADENI 2951
	Existing Licence D NO. 45011204	• Holder: ME SEBEKO 60087	6)	Existing Licence Holder Address: P.O BOX 14193 MADADENI 2951
7) -	Type of applicat	ion: DECEASED TRANSFER	8)	Operating Licence Number: LGKZN0103001081
	Vehicle Type: M		10)	1 X 15 (SEATED) + 0 (STANDING)
11) 12.1	Region: AMAJUI	057625 - NEWCASTLE (MADADENI 6) TO VRYHEID		
12.1	FROM NEWCAS ACROSS TERMII PROCEED STRA TURN LEFT AT C	ILE TAXI RANK AND FROM MADADENI SECTION 6 TO VRYH NUS STREET, INTO VOORTREKKER STREET, TURN LEFT AN IGHT VIA ARBOR PARK SUBURBS, TURN LEFT ENTER N11 I	road Pr He same	M NEWCASTLE TAXI RANK IN NEWCASTLE PROCEED STRAIGHT ND STREET, TURN RIGHT AT ALLAN STREET (MAIN STREET) OCEED STRAIGHT, TURN RIGHT INTO P483 PROCEED STRAIGHT ROAD TO CAVERN ROBOT, TURN LEFT AT ROBOT, ENTER P483 N ENTER R34 ROAD PROCEED.
12.2	FROM NEWCAS	N11, TURN LEFT TO HELPMEKKAR, TURN TO PETERS ROA	D, TURN	LEFT TO KIRKLAND STREET, TURN RIGHT ENTER ALLEN STREET, RIGHT TO COLENSE ROAD, TURN LEFT TO R103, ENTER RT TAXI RANK. RETURN WITH THE SAME ROUTE TO NEWCASTLE.
12.3	FROM NEWCAS			ENTER VOORTREKKER STREET TURN LEFT AT KIRKLAND STREET, I, TURN LEFT ENTER LADYSMITH APPROVED TAXI RANK RETURN
12.4	FROM NEWCAS STREET, TURN F INDUSTRIAL, TU	057628 - NEWCASTLE TO PITERMARITZBURG. I'LE APPROVED TAXI RANK PROCEED ACROSS TERMINUS. RIGHT ENTER ALLEN STREET, TURN LEFT TO N11, TURN LE RN RIGHT TO COLENSO ROAD, TURN RIGHT TON3, TURN L I'URG APPROVED TAXI RANK. RETURN WITH THE SAME RO	EFT TO HE	
12.5	2100F52206LS10057629 - NEWCASTLE TO DURBAN FROM NEWCASTLE APPROVED TAXI RANK, PROCEED ACROSS TERMINUS STREET, TURN RIGHT AT VOORTREKKER STREET, TURN LEFT INTO KIRKLAND STREET, TURN RIGHT ENTER ALLEN STREET PROCEED STRAIGHT, TURN RIGHT TO N11, TURN LEFT TO HELPMEKKAR, TURN RIGHT TO PETERS ROAD, TURN RIGHT TO COLENSO ROAD, TURN LEFT TO R103, TURN LEFT TO N3, TURN LEFT TO ALICE STREET, TURN LEFT TO ALBERT ROAD, TURN RIGHT TO MNGENI ROAD ENTER APPROVED DURBAN TAXI RANK CORNER OF UMNGENI ROAD AND OSBORN ROAD. RETURN WITH THE SAME ROUTE TO NEWCASTLE.			
12.6	FROM MADADEN	0057631 - MADADENI TO ALL SECTIONS II SHOPRITE SHOPPING CENTRE TO ALL SECTIONS WITHIN PRITE SHOPPING CENTRE.		ENI TOWNSHIP. PICK AND DROP TO AND FROM AND TURN TO
12.7	FROM TAXI RAN STREET, PROCE TURN RIGHT INT STRAIGHT VIA A	ED STRAIGHT TURN RIGHT AT DRAKENSBURG DRIVE PRO O AMETHYST ROAD PROCEED STRAIGHT TURN RIGHT AT	STREET CEED ST DRAKEN	TURN LEFT INTO KIRKLAND STREET, TURN LEFT INTO ALLEN RAIGHT, VIA MONTE VISTA, TURN LEFT INTO AQUAMARINE DRIVE, SBURG DRIVE, TURN LEFT INTO VICTORIA ROAD PROCEED ROBOT INTO ALLEN STREET PICK AND DROP TO AND FROM.
12.8	MADADENI TO S FROM MADADEN UTRECHT, TURN RIVER ENTER R: STRAIGHT VIA B ENTER R618 RO SAME ROUTE TO	I RIGHT AT UTRECHT ROAD INTERSECTION ENTER R34 RC 33 AND R34 TO VRYHEID PROCEED STRAIGHT AT CROSS F HEKUZULU TOWNSHIP ENTER R69 ROAD LOUWSBURG, PR AD VIA NGOME FOREST, VIA BENEDICT HOSPITAL TO NON 0 MADADENI SECTION 6 AND NEWCASTLE.	AD PROC ROADS BE ROCEED S	LEFT ROAD INTERSECTION ENTER P483 ROAD, VIA OSIZWENI TO CEED STRAIGHT VIA NHLAZADELO SCHOOL, TURN LEFT AT BLOOD FFORE REACHING VRYHEID ON REACHING R34 ROAD PROCEED STRAIGHT VIA DRIEFONTEIN, VIA CORONATION, TURN RIGHT OWN PROCEED STRAIGHT ENTER NONGOMA TAXI RANK, RETURN
12.9	FROM MADADEN VOORTREKKER LEFT INTO N11 F INTERSECTION BP GARAGE ON STRAIGHT VIA M BOXER SHOPPI	IOAD PROCEED STRAIGHT TURN RIGHT TO P483 ROAD VI ENTER R34 ROAD PROCEED STRAIGHT TURN LEFT AT BLC ROAD TO VRYHEID, TURN RIGHT AT CROSS ROADS BEFOI IELMOTH, TURN LEFT AT ENKWALINI NDUNDULU AREA PRO NG CENTER ENTER ?A? TAXI RANK EMPANGENI, RETURN S	AT ALLEN A BLAAUE ODRIVEF RE ENTEF OCEED S	STREET PROCEED STRAIGHT VIA ARBOR PARK SUBURB, TURN IOSCH OSIZWENI TO UTRECHT, TURN RIGHT AT UTRECHT ROAD R ENTER R33 ROAD AND R34 PROCEED STRAIGHT VIA STILWATER RING VRYHEID PROCEED ON R34 ROAD VIA VRYHEID PROCEED TRAIGHT ON R34 ENTER EMPANGENI MAIN ROAD TURN RIGHT AT
12.10	2100F52202BQ00	0057662 - NEWCASTLE TO NORMANDEEN		
	LENNOXTON WI	ILE TAXI RANK EXIT WITH TERMINUS STREET TURN LEFT V TH ROAD P39 TO NORMANDIEN PICK AND DROP RETURNIN		
12.11		0057663 - NEWCASTLE TO UTRECHT		
				KLAND STREET AND TURN LEFT TO 31 ALLEN STREET AND TURN ECHT INTO APPROVED TAXI RANK AND RETURN BACK USING THE
12.12	2100F521004P10	057664 - NEWCASTLE TO DUNDEE.		
	STREET, TURN F	UTTERNSPRUT TURN LEFT TO DUNDEE ENTER LANDMAN	1 PROCE	ENTER VOORTREKKER STREET TURN LEFT TO KIRKLAND ED STRAIGHT TURN LEFT TO R621 VIA NDH ENTER PROCEED TURN LEFT ENTER DUNDEE APPROVED TAXI RANK RETURN WITH

		transport		GAZETTE
22		Department:		
		Transport		
143	Matrice AND	Province of KwaZulu-Natal		REGION: ALL
12.13	FROM MADADE COLLEGE, MAG KWASBALI TAVI STRAIGHT TO B INGAGANE ROA (MATUKUSA) RO NEWCASTLE IN	IISTRATE OFFICE. OR FROM MADADENI I ERN (BETWEEN 2 AND 3), TURN LEFT ME BY GARAGE, AMAJUBA DISTRICT MUNIC AD INTERSECTION. TURN RIGHT AT THE DBOT PROCEED STRAIGHT TO RAILWAY TO ARBOR PARK TOWN HOUSES, PROC ER STREET PROCEED ACROSS TERMIN	IN LEFT INTO BEER WHOLESALE, TURN RIGHT IBRARY, TURN RIGHT TO ROAD INTERSECTION THODIST CHURCH, PROCEED TO SECTION 1 C PALITY OFFICE, IKHWEZI SECTION/POLICE STA ROBOT CROSSING INGAGANE RIVER TO MATU STATION KARBOCHEM. TURN LEFT ENTER RO EED ON ALLEN STREET ENTER NEWCASTLE. T	N BETWEEN SECTION 2 AND 3, TURN LEFT TO LINIC, KHUZANI SHOPPING CENTRE, PROCEED ATION, TURN RIGHT AT ROBOT, TURN RIGHT TO KUSA NEW TOWNSHIP AT KEYWAY MOTORS AD N11 AND RIGHT INTO ALLEN STREET TO
12.14	FROM ZENZELE FOR DEAF, TUR POLICE STATIO TOWNSHIP. AT AT ROBOT, PRC OFFICE, VIA KH MADADENI POL PROCEED STRA TEXTILE INDUS PROCEED TUR KHUZANI SHOP POLICE STATIO	IN LEFT CLINIC NO.5, SECTION5, VIA NTC N, TURN RIGHT TO INGAGANE INTERSEC KEWAY MOTORS (MATUKUSA) ROBOT T DCEED. TURN LEFT AT CLINIC 3 SECTION UZANI SHOPPING CENTER, LEFT AT BP I.CE STATION ROBOT, PROCEED STRAIG AIGHT, TURN AT KEWAY MOTORS INTO A TRIES OFFLOAD AND LOAD ALL AROUNE N LEFT AT CLINIC 3 SECTION 3 VIA KWAS PING CENTER, LEFT AT BP GARAGE VIA N ROBOT, PROCEED TO NEWCASTLE OF	ADADENI HOSPITÁL, TURN LEFT AT THOKOZA 3 DBEKO L. P. SCHOOL, TURN LEFT OR RIGHT AM CTION, TURN RIGHT AT THE ROBOT CROSSING URN RIGHT AT INTERSECTION BETWEEN 5 ANU 3 VIA KWASIBALI TAVERN, TURN LEFT AT MET GARAGE, VIA MAGISTRATE VIA AMAJUBA DISTF HT TURN RIGHT INTO P483 ROAD TO MATUKUS SIPHEPHE ROAD PROCEED STRAIGHT ENTER D TEXTILE INDUSTRIES OR RETURN WITH SAME BBALI TAVERN, LEFT AT METHODIST, VIA SECTI RAGISTRATES OFICE VIA AMAJUBA DISTRICT R RETURN WITH SAME ROUTE TO APPROVED O	IAJUBA COLLEGE, VIA MAGISTRATE OFFICE, VIA INGAGANE RIVER, VIA MATUKUSA NEW D 2 TOWARDS BEER WHOLESALE, TURN LEFT 'HODIST, VIA SECTION I, VIA AMAJUBA DISTRICT 'RICT, VIA IKHWEZI SECTION, TURN RIGHT AT SA NEW SETTLEMENT (PICK AND DROP) ALBERT WESSELS DRIVE TO NEWCASTLE E ROUTE TO MADADENI APPROVED TAXI RANK. ION 1, VIA AMAJUBA DISTRICT OFFICE, VIA 'VIA IKHWEZI SECTION, RIGHT AT MADADENI
12.15	FROM BREWER TURN RIGHT AC STRAIGHT, TUR ROAD INTERSE VIA AMAJUBA T OFFICE PROCE VIA RAILWAY ST TOWN HOUSES	CROSS ROAD MOYOMUHLE TAXI RANK, T IN LEFT ZENZELE SHOPPING CENTER AT CTION SHORT HOMES. VIA CRIIPPLE CED ECHNOLOGY CENTRE, LEFT ENTER RO/ ED STRAIGHT TO INGAGANE RIVER, VIA TATION, KARBOCHEM, TURN LEFT ENTER N, PROCEED ON ALLEN STREET ENTER N	RN (KWAMSIMANGO), TURN LEFT AT BREWERY	BETWEEN HOSPITAL AND SECTION 6, PROCEED ND MADADENI HOSPITAL. TURN RIGHT AT S) ROAD BETWEEN SECTION 5 OPENING VELD, A, VIA AMAJUBA COLLEGE, VIA MAGISTRATE STREET TO NEWCASTLE, VIA ARBOR PARK TURN RIGHT AT VOORTREKKER STREET,
12.16	2202BR2202BR0	00057620 - MADADENI (JOBSTOWN / EMA	ASONDEZA) TO MADADENI	
	PRIMARY SCHO VIA ISCOR HOS PROCEED STRA MASONDEZA. A CLINIC, TURN R SECTION 1 TAX	DOL, PROCEED ACROSS THEKU RIVIA MA TEL (INGQAYI HOSTEL) PROCEED STRAI AIGHT TURN LEFT SHOPRITE CHECKERS LITERNAIVE ROUTE FROM KWAMDLALOS IIGHT AT ROAD INTERSECTION PROCEEI II RANK VIA EKHUZANI, VIA EMBONGOLW DCEED STRAIGHT ENTER MAGISTRATE A	ASKRAAL PROCEED STRAIGHT, ENTER SECTIO	URN RIGHT AT CORNER HOUSE KWAMDLALOSE F-LOAD AND RETURN WITH SAME ROUTE TO HECKERS SHOPPING CENTER, VIA SECTION 3 THODIST CHURCH PROCEED STRAIGHT VIA IA MADADENI POLICE STATION AT THE ROBOT
12.17	2202BR2202BR0	00057621 - MADADENI TO MADADENI (SIE	BHASHA KILBARCHAN)	
		STLE TAXI RANK, TURN LEFT INTO TERM HT AT ALLEN STREET.	INUS STREET, TURN RIGHT AT VOORTREKKER	STREET, TURN LEFT AT KIRKLAND STREET,
	ALTERNATIVE.			
	HOSPITAL NEW VILLAGE RETUP INGAGANE ROA PROCEED STRA	CASTLE PRISON TURN RIGHT INTO ALLE RN SAME ROUTE ACROSS N11, LEFT INT AD, TURN LEFT TO KILBARCHEN GOLF CI	EN STREET, PROCEED TURN RIGHT INTON11 LA	VENUE RETURN SAME ROUTE TURN LEFT INTO THELEZI STREET VIA OLD POWERSTATION.
	ALTERNATIVE.			
	STREET, PROCI HOSPITAL STRE ROAD TO MADA PROCEED STRA	EED STRAIGHT TURN LEFT AT SUTHERL EET PROCEED STRAIGHT TURN RIGHT A DDENI, OSIZWENI AND UTRECHT, TURN F AIGHT ENTER VEZIBUHLE SETTLEMENT	DSS TERMINUS STREET, TURN LEFT AT VOORT AND STREET VIA PICK N PAY SHOPPING CENTI LLEN STREET VIA ARBOR PARK SUBURB, TURR NGHT KARBOCHEM VIA KARBOCHEM PROCEEI (KNOWN AS EMPONGPONGWENI) RETURN WIT IN RIGHT TO BALLANGEIGCH AND RETURN ANI	ER VIA TECHNIKON SA. TURN LEFT AT N LEFT ENTER N11 TURN RIGHT INTO P483 D STRAIGHT VIA ROY POINT CEMETERY, H THE SAME ROUTE TO NEWCASTLE
12.18	FROM MADADE MUNICIPALITY ( METHODIST CH AT KWAMABOY, CLINIC, AND PA ZENZELE SHOP LEFT AT AMAZU ENTERPRISE, T UTRECHT VIA N STRAIGHT VIA ( RESTAURANT A POST OFFICE (( VIA LONG HOMI DEPOT. ON THE VILAKAZI CORN	OFFICES. TURN RIGHT AT BP GARAGE P IURCH. SECTIONS 1 PROCEED STRAIGH A. VIA EHASHINI STOP. VIA ST HOHN CHH IOCEED VIA MADADENI LIBRARY, VIA BE IPING CENTER, TURN RIGHT AND TURN I JLU HIGH SCHOOL, TURN RIGHT AT ROA URN RIGHT AT MADADENI BREWERY VI/ IINE MILE STOP, VIA BLAAUBOSCH AREA QHUBIMFUNDO S. P. SCHOOL AND VIA X NND HLANGANANI SHOPPING CENTRE, P OSIZWENI) AND S.A.P.S. STATION, TURN ES HOUSING, TURN RIGHT AT MATSHEK E THIRD ROAD FROM KHUZANI SHOPPIN IER HOUSE, VIA 5 STAR CENTRE AND FI		CH, VIA KHUZANI SHOPPING CENTRE VIA ERSIDE HOUSES AND SECTION 3 TURN RIGHT CENTER VIA CLINIC SECTION 3, TURN LEFT AT ING STATION. PROCEED STRAIGHT, AT N SECTION 6 AND MADADENI HOSPITAL, TURN AND SECTION7), VIA MADODA SHOPPING ROBOT ENTER ROAD TO OSIZWENI AND TER OSIZWENI TOWNSHIP (SOUTH), PROCEED SHU STOP. TURN LEFT AT MPHAZIMA 'ERSECTION VIA OSIZWENI BUSINESS ARE, VIA N LEFT KWAMBHOKO (SAND SUPPLY DEPORT) ENTRE, AND MASKOPHASINI, TURN LEFT AT HOPPING CENTER, TURN RIGHT AT KWA V. LIQUOR STORE. PROCEED STRAIGHT VIA

		transport	GAZETTE
2		Department:	
		Transport	REGION: ALL
	AND AND A AND A	Province of KwaZulu-Natal	REGION: ALL
12.19	2100F52202BQ0	00057623 - NEWCASTLE TO NEWCASTLE (IMPO	NDO/BAHLOKAZI)
	STREET, VIA PI PROCEED VIA ( CHEMSFORD R CHEMPSFORD SAME ROAD R6 RIGHT AT CHEL	CK N PAY SHOPPING CENTRE, PROCEED STR/ CALTEX GARAGE (PETROL), VIA RICHVIEW CIVI IOAD, VIA FARMERS ASSOCIATION AUCTION S/ ROAD, PROCEED STRAIGHT. AT CHEMPSFORE 321 FROM HAIGH SCHOOL VIA CHEMSFORD WA MSFORD DAM. RETURN WITH THE SAME ROU	ERMINUS STREET, TURN LEFT AT GURTHERLAND STREET, TURN RIGHT AT SCOTTS NGHT VIA CAPRICORNA HOTEL, ENTER BOUNDARY STREET AT LENOXTON TOWNSHIP, C HALL, VIA BABS SCRAP YARD, VIA NCANDU COMBINED SCHOOL, TURN LEFT AT NLE, TURN RIGHT TO ROAD D502 TO EKUSENI YOUTH DEVELOPMENT CENTRE, ENTER DAM, TURN RIGHT INTO ROAD R621 TO BAHLOKAZI HIGH SCHOOL. RETURN WITH THE TER WORKS. RETURN WITH THE SAME ROUTE FROM GIJIMA SCHOOL R621, TURN TE TO NEWCASTLE APPROVED TAXI RANK.
12.20		00057624 - MADADENI TO NEWCASTLE	
	RIGHT ENGULU LEFT AT LOKOT INTERSECTION AT EVETHU MO CENTRE ENTEF CRIPPLE CENTI MAGISTRATES MATUKUSA NEV EMABHODINI PI VIA KADBRO VE PROCEED STR/ TURN LEFT AT TURN LEFT AT	IBENI OR KUSAKUSA ENTER M-SECTION 7, VIA FIWAYO BRICK & TILE SUPPLY, TURN RIGHT A ENTER ROAD BETWEEN SECTION 7 (LO AND S TORS SPARES. PROCEED STRAIGHT ON ROAD R ROAD BETWEEN SECTION 5 MADADENI HOSF RE, VIA CIRCUIT OFFICE, VIA AMAJUBA TECHN OFFICE, VIA MADADENI POLICE STATION PROV W SETTLEMENT, TURN RIGHT KEYWAY ROBOT ROCEED STRAIGHT VIA ENGINE GARAGE, PRO EHICLE TESTING ENTER HARDWICK STREET, T AIGHT, TURN LEFT KINGS HOTEL ENTER HARD	UKHULU SUPERMARKET, TURN LEFT AT THE CORNER PROCEED STRAIGHT, TURN EYAKHO SHOPPING COMPLEX PROCEED STRAIGHT VIA EKHAMDUZE STORE, TURN T EKHAMDUZELIQUOR STORE ENTER L SECTION PROCEED, STRAIGHT TURN RIGHT, AT SECTION 6, TURN LEFT PROCEED STRAIGHT, VIA AMAZULU HIGH SCHOOL, TURN LEFT D BETWEEN MADADENI HOSPITAL AND SECTION 6, TURN LEFT AT ZENZELE SHOPPING PITAL, PROCEED STRAIGHT TURN RIGHT ENTER ROAD SECTION 5 AND OPEN VELD, VIA DLOGY CENTRE PROCEED STRAIGHT TURN LEFT, VIA AMAJUBA COLLEGE, VIA SEED STRAIGHT ACROSS ROBOT, TURN RIGHT ON P483 ROAD, TO NEWCASTLE, VIA ENTER ASIPHEPHE ROAD PROCEED STRAIGHT ENTER ALBERT WESSELS DRIVE, VIA CEED STRAIGHT ACROSS A WAY STOP TURN RIGHT AT ROBOT INTO FARADAY STREET, INR OR PROCEED STRAIGHT, VIA VLAM CRESCENT TURN RIGHT AT HARDWICK STREET ING STREET PROCEED STRAIGHT, TURN LEFT. ALLEN STREET PROCEED STRAIGHT, KKER STREET PROCEED STRAIGHT TERMINUS ENTER APPROVED NEWCASTLE TAXI
12.21	FROM APPROV KIRKLAND STRI INTO P483 ROA BLOOD RIVER F	EET, TURN RIGHT AT ALLEN STREET PROCEEL D VIA OSIZWENI TO UTRECHT, TURN RIGHT AT PROCEED STRAIGHT ACROSS R33 ROAD ENTE	IGHT ACROSS TERMINUS STREET INTO VOORTREKKER STREET, TURN LEFT AT STRAIGHT, VIA ARBOR PARK SUBURB. TURN LEFT ENTER N11 ROAD, TURN RIGHT UTRECHT ROAD INTERSECTION ENTER ROAD R34 ROAD. PROCEED STRAIGHT AT R P54 ROAD TO NQUTHU, TURN LEFT AT KWAGRACE SHOPPING CENTRE PROCEED ONDLO TAXI RANK. RETURN SAME ROUTE TO NEWCASTLE.
12.22	FROM APPROV KIRKLAND STRI RIGHT INTO P44	EET, TURN RIGHT AT ALLEN STREET PROCEED 83 ROAD VIA OSIZWENI ROAD TO UTRECHT, TU ER CROSSROAD PROCEED ACROSS R33 ROAD	IGHT ACROSS TERMINUS STREET INTO VOORTREKKER STREET, TURN LEFT AT ) STRAIGHT, VIA ARBOR PARK SUBURB, TURN LEFT ENTER N11 ROAD THEN TURN JRN RIGHT AT UTRECHT ROAD INTERSECTION ENTER R34 ROAD. PROCEED STRAIGHT ENTER P54 ROAD TO NQUTHU APPROVED TAXI RANK DESTINATION, RETURN SAME
12.23	FROM NEWCAS KIRKLAND STRI STRAIGHT, TUF STRAIGHT, TUF PROCEED STRA	EET, TURN RIGHT AT ALLEN STREET PROCEEL RN RIGHT INTO P483 VIA OSIZWENI TO UTRECH RN LEFT AT BLOOD RIVER ENTER R33 ROAD AN	TERMINUS STREET INTO VOORTREKKER STREET PROCEED STRAIGHT, TURN LEFT AT D STRAIGHT VIA ARBOR PARK SUBURB, TURN LEFT ENTER N11 ROAD PROCEED IT, TURN RIGHT AT UTRECHT ROAD INTERSECTION ENTER R34 ROAD PROCEED ID R34 PROCEED STRAIGHT TO VRYHEID, TURN LEFT AT STILWATER BP GARAGE G TURN RIGHT AT KRUGER STREET PROCEED STRAIGHT ENTER PAULPIETERSBURG
12.24	FROM NEWCAS (MAIN STREET) OSIZWENI, UTR INTERSECTION PROCEED ON F	PROCEED STRAIGHT TO ARBOR PARK SUBUR RECHT TURN RIGHT AT UTRECHT ROAD INTERS ENTER R33 AND R34 PROCEED STRAIGHT TO 334 TO BHEKZULU TOWNSHIP ENTER R69 ROA	TERMINUS STREET TURN LEFT AT KIRKLAND STREET TURN RIGHT AT ALLEN STREET B TURN LEFT ENTER N11 ROAD, PROCEED STRAIGHT TURN RIGHT INTO R483 TO SECTION ENTER R34 ROAD PROCEED STRAIGHT TURN LEFT AT BLOODRIVER ROAD STILWATER BP GARAGE TURN RIGHT AT CROSS ROAD BEFORE REACHING VRYHEID D TO LOUWSBURG TURN LEFT AT ROAD INTERSECTION ENTER R66 ROAD TO MAGUDU, NGOLA TAXI RANK RETURN SAME ROUTE TO NEWCASTLE.
12.25	FROM NEWCAS ALLEN STREET R621 ROAD TO	PROCEED STRAIGHT TO ARBOR PARK SUBUR	RN LEFT AT VOORTREKKER STREET TURN LEFT KIRKLAND STREET, TURN RIGHT INTO RB, TURN RIGHT INTO N11 ROAD PROCEED STRAIGHT TO BALLENGICH TURN LEFT INTO TURN RIGHT ENTER DANNHAUSER TOWN TURN LEFT TO DANNHAUSER APPROVED
12.26	2207GY2202DH	10047662 - NQUTHU TO LADYSMITH	
	KAREL LANDMA	AN STREET, JOINING R68 AND PROCEED ALON	T INTO R33 TO DUNDEE, PASSING THROUGH DUNDEE ALONG VICTORIA STREET, INTO G R68, BYPASSING GLENCOE, LEFT INTO ALONG N11-2 TO LADYSMITH. AT THE FIRST LING ROAD TAXI RANK AND RETURN ALONG THE FORWARDS ROUTE IN REVERSE
12.27	2202BR2100F50	00057611 - MADADENI TO NEWCASTLE	
	RIVERSIDE HOU SECTION 1 RAN PROCEED STR/ STATION MADA STATION MATU LEFT ENTER RC ENTER NEWCA	USING AT FOUR WAY STOP PROCEED STRAIGH IK PROCEED STRAIGHT, TURN LEFT AT KWAM, AIGHT, TURN RIGHT EMBONGOLWENI CHURCH DENI AT ROBOT, TURN RIGHT TO INGAGANE IN IKUSA NEW TOWNSHIP AT KEYWAY MOTORS (I JAD N11 AND TURN RIGHT INTO ALLEN STREE	JSING AND THE RIVERSIDE PROCEED STRAIGHT ON ROAD BETWEEN SECTION 3 AND TT VIA METHODIST CHURCH VIA SECTION 1 CLINIC AND TAXI RANK, TURN RIGHT AT AVUSO CONRER HOUSE PROCEED STRAIGHT, TURN LEFT AT LUTHERAN CHURCH I, VIA BP GARAGE, VIA AMAJUBA DISTRICT OFFICE IKHWEZI SECTION AND VIA SAPS ITERSECTION, TURN RIGHT AT THE ROBOT CROSSING INGAGANE RIVER VIA RAILWAY MATUKUSA) ROBOT PROCEED STRAIGHT VIA RAILWAY STATION KARBOCHEM, TURN I TO NEWCASTLE, VIA ARBOR PARK TOWN HOUSES, PROCEED ON ALLEN STREET I RIGHT AT VOORTREKKER STREET PROCEED STRAIGHT ACROSS TERMINUS STREET OWNSHIP.
	TURN RIGHT AT ENGINEERING I KARDBRO TEST TURN RIGHT AT RIGHT INTO VO	INDUSTRY. PROCEED STRAIGHT VIA ENGINE G TING STATION, TURN RIGHT ENTER HARDWICK F BP GARAGE AND BRAD LOWS FURNISHERS, I	SELS ROAD VIA EMABHODINI NEWCASTLE TEXTILE INDUSTRIES AND HEAVY ARAGE. VIA FOUR WAY STOP PROCEED STRAIGHT, TURN RIGHT AT ROBOT VIA . STREET, TURN LEFT AT KINGS HOTEL INTO HARDING STREET PROCEED STRAIGHT, NTO ALLEN STREET PROCEED STRAIGHT, TURN LEFT AT KIRKLAND STREET, TURN ROSS TERMINUS STREET ENTER NEWCASTLE APPROVED TAXI RANK. RETURN WITH

		transport		GAZETTE
2		Department:		LGKZNG47-2023-FEB
		Transport		REGION: ALL
	SAUE SAUE	Province of KwaZulu-Natal		REGION. ALL
1)	Application Nun	nber: APP0151138	2)	Gazette Number: LGKZNG47-2023-FEB
3)	Applicant: M SIE ID NO. 63101456		4)	Applicant Address: PO BOX 5339
		ADADENI TAXI OWNERS ASSOCIATION		NEWCASTLE 2940
5)	Existing Licence ID NO. NOT APP	e Holder: NOT APPLICABLE LICABLE	6)	Existing Licence Holder Address: NOT APPLICABLE
7)	Type of applicat	ion: NEW OPERATING LICENCE	8)	Operating Licence Number: NOTAVAILABLE
9)	Vehicle Type: M		10)	1 X 15 (SEATED) + 0 (STANDING)
11)	Region: AMAJU	BA		
12.1	2100F521004P10	0057664 - NEWCASTLE TO DUNDEE.		
	STREET, TURN I	RIGHT ENTER ALLEN STREET, PROCEED TURN LEFT TO N <sup>.</sup> IUTTERNSPRUT TURN LEFT TO DUNDEE ENTER LANDMAN	1 PROCE	ENTER VOORTREKKER STREET TURN LEFT TO KIRKLAND EED STRAIGHT TURN LEFT TO R621 VIA NDH ENTER PROCEED TURN LEFT ENTER DUNDEE APPROVED TAXI RANK RETURN WITH
12.2	FROM MADADEN VOORTREKKER LEFT INTO N11 F INTERSECTION BP GARAGE ON STRAIGHT VIA M	ROAD PROCEED STRAIGHT TURN RIGHT TO P483 ROAD VI. ENTER R34 ROAD PROCEED STRAIGHT TURN LEFT AT BLC ROAD TO VRYHEID, TURN RIGHT AT CROSS ROADS BEFO	AT ALLEN A BLAAUI OODRIVE RE ENTE OCEED S	I STREET PROCEED STRAIGHT VIA ARBOR PARK SUBURB, TURN 30SCH OSIZWENI TO UTRECHT, TURN RIGHT AT UTRECHT ROAD R ENTER R33 ROAD AND R34 PROCEED STRAIGHT VIA STILWATER RING VRYHEID PROCEED ON R34 ROAD VIA VRYHEID PROCEED ITRAIGHT ON R34 ENTER EMPANGENI MAIN ROAD TURN RIGHT AT
12.3	FROM NEWCAS			ENTER VOORTREKKER STREET TURN LEFT AT KIRKLAND STREET, T, TURN LEFT ENTER LADYSMITH APPROVED TAXI RANK RETURN
12.4	FROM NEWCAS TURN RIGHT TO	N11, TURN LEFT TO HELPMEKKAR, TURN TO PETERS ROA	D, TURN	LEFT TO KIRKLAND STREET, TURN RIGHT ENTER ALLEN STREET, RIGHT TO COLENSE ROAD, TURN LEFT TO R103, ENTER RT TAXI RANK. RETURN WITH THE SAME ROUTE TO NEWCASTLE.
12.5	FROM NEWCAS STREET, TURN I INDUSTRIAL, TU		EFT TO H	
12.6	MADADENI TO S FROM MADADEN UTRECHT, TURM RIVER ENTER R STRAIGHT VIA E ENTER R618 RO	N RIGHT AT UTRECHT ROAD INTERSECTION ENTER R34 RC 33 AND R34 TO VRYHEID PROCEED STRAIGHT AT CROSS I BHEKUZULU TOWNSHIP ENTER R69 ROAD LOUWSBURG, PI	DÁD PRO ROADS B ROCEED	LEFT ROAD INTERSECTION ENTER P483 ROAD, VIA OSIZWENI TO CEED STRAIGHT VIA NHLAZADELO SCHOOL, TURN LEFT AT BLOOD EFORE REACHING VRYHEID ON REACHING R34 ROAD PROCEED STRAIGHT VIA DRIEFONTEIN, VIA CORONATION, TURN RIGHT OWN PROCEED STRAIGHT ENTER NONGOMA TAXI RANK, RETURN
12.7	FROM APPROVE KIRKLAND STRE RIGHT INTO P48	ET, TURN RIGHT AT ALLEN STREET PROCEED STRAIGHT, 13 ROAD VIA OSIZWENI ROAD TO UTRECHT, TURN RIGHT A R CROSSROAD PROCEED ACROSS R33 ROAD ENTER P54	VIA ARBO T UTREC	NUS STREET INTO VOORTREKKER STREET, TURN LEFT AT DR PARK SUBURB, TURN LEFT ENTER N11 ROAD THEN TURN HT ROAD INTERSECTION ENTER R34 ROAD. PROCEED STRAIGHT NQUTHU APPROVED TAXI RANK DESTINATION, RETURN SAME
12.8	FROM APPROVE KIRKLAND STRE INTO P483 ROAL BLOOD RIVER P	ET, TURN RIGHT AT ALLEN STREET PROCEED STRAIGHT, D VIA OSIZWENI TO UTRECHT, TURN RIGHT AT UTRECHT R	VIA ARBO OAD INT TO NQU	NUS STREET INTO VOORTREKKER STREET, TURN LEFT AT DR PARK SUBURB. TURN LEFT ENTER N11 ROAD, TURN RIGHT ERSECTION ENTER ROAD R34 ROAD. PROCEED STRAIGHT AT I'HU, TURN LEFT AT KWAGRACE SHOPPING CENTRE PROCEED ETURN SAME ROUTE TO NEWCASTLE.
12.9	FROM NEWCAS ACROSS TERMI PROCEED STRA TURN LEFT AT C	NUS STREET, INTO VOORTREKKER STREET, TURN LEFT A NGHT VIA ARBOR PARK SUBURBS, TURN LEFT ENTER N11	T KIRKLA ROAD PF HE SAME	M NEWCASTLE TAXI RANK IN NEWCASTLE PROCEED STRAIGHT ND STREET, TURN RIGHT AT ALLAN STREET (MAIN STREET) IOCEED STRAIGHT, TURN RIGHT INTO P483 PROCEED STRAIGHT ROAD TO CAVERN ROBOT, TURN LEFT AT ROBOT, ENTER P483 N ENTER R34 ROAD PROCEED.
12.10	FROM NEWCAS (MAIN STREET) OSIZWENI, UTRI INTERSECTION PROCEED ON R TURN LEFT ENT	PROCEED STRAIGHT TO ARBOR PARK SUBURB TURN LEF ECHT TURN RIGHT AT UTRECHT ROAD INTERSECTION EN ENTER R33 AND R34 PROCEED STRAIGHT TO STILWATER 34 TO BHEKZULU TOWNSHIP ENTER R69 ROAD TO LOUWS ER N2 ROAD PROCEED STRAIGHT ENTER PONGOLA TAXI	T ENTER TER R34 I BP GARA SBURG T	URN LEFT AT KIRKLAND STREET TURN RIGHT AT ALLEN STREET N11 ROAD, PROCEED STRAIGHT TURN RIGHT INTO R483 TO ROAD PROCEED STRAIGHT TURN LEFT AT BLOODRIVER ROAD GE TURN RIGHT AT CROSS ROAD BEFORE REACHING VRYHEID JRN LEFT AT ROAD INTERSECTION ENTER R66 ROAD TO MAGUDU, TURN SAME ROUTE TO NEWCASTLE.
12.11	2202BQ2207B50	0057663 - NEWCASTLE TO UTRECHT		
				RKLAND STREET AND TURN LEFT TO 31 ALLEN STREET AND TURN ECHT INTO APPROVED TAXI RANK AND RETURN BACK USING THE

		transport		GAZETTE
2		Department:		
		Transport		
	And a state of the state of the state of the state of the state of the state of the state of the state of the state of the state of the state of the state of the state of the state of the state of the state of the state of the state of the state of the state of the state of the state of the state of the state of the state of the state of the state of the state of the state of the state of the state of the state of the state of the state of the state of the state of the state of the state of the state of the state of the state of the state of the state of the state of the state of the state of the state of the state of the state of the state of the state of the state of the state of the state of the state of the state of the state of the state of the state of the state of the state of the state of the state of the state of the state of the state of the state of the state of the state of the state of the state of the state of the state of the state of the state of the state of the state of the state of the state of the state of the state of the state of the state of the state of the state of the state of the state of the state of the state of the state of the state of the state of the state of the state of the state of the state of the state of the state of the state of the state of the state of the state of the state of the state of the state of the state of the state of the state of the state of the state of the state of the state of the state of the state of the state of the state of the state of the state of the state of the state of the state of the state of the state of the state of the state of the state of the state of the state of the state of the state of the state of the state of the state of the state of the state of the state of the state of the state of the state of the state of the state of the state of the state of the state of the state of the state of the state of the state of the state of the state of the state of the state of the state of the state of the state of the state of the state of the	Province of KwaZulu-Nat	al	REGION: ALL
12.12	STRAIGHT, TURI N11 ROAD PROC ROAD PROCEEL BP GARAGE PRO	N LEFT AT KIRKLAND STREET, TURN CEED STRAIGHT, TURN RIGHT INTO ) STRAIGHT, TURN LEFT AT BLOOD	ANK, PROCEED STRAIGHT ACROSS TERMINUS STR I RIGHT AT ALLEN STREET PROCEED STRAIGHT VI P483 VIA OSIZWENI TO UTRECHT, TURN RIGHT AT U RIVER ENTER R33 ROAD AND R34 PROCEED STRAI TO PAULPIETERSBURG TURN RIGHT AT KRUGER S JTE TO NEWCASTLE.	A ARBOR PARK SUBURB, TURN LEFT ENTER UTRECHT ROAD INTERSECTION ENTER R34 GHT TO VRYHEID, TURN LEFT AT STILWATER
12.13	FROM MADADEN COLLEGE, MAGI KWASBALI TAVE STRAIGHT TO BI INGAGANE ROA (MATUKUSA) RC NEWCASTLE INT	STRATE OFFICE. OR FROM MADADE RN (BETWEEN 2 AND 3), TURN LEFT P GARAGE, AMAJUBA DISTRICT MU D INTERSECTION. TURN RIGHT AT T BOT PROCEED STRAIGHT TO RAILU O ARBOR PARK TOWN HOUSES, PF ER STREET PROCEED ACROSS TEF	IEWCASTLE TURN LEFT INTO BEER WHOLESALE, TURN RIGHT A INI LIBRARY, TURN RIGHT TO ROAD INTERSECTION METHODIST CHURCH, PROCEED TO SECTION 1 CL NICIPALITY OFFICE, IKHWEZI SECTION/POLICE STA HE ROBOT CROSSING INGAGANE RIVER TO MATUW VAY STATION KARBOCHEM. TURN LEFT ENTER ROA IOCEED ON ALLEN STREET ENTER NEWCASTLE. TU MINUS STREET ENTER APPROVED NEWCASTLE TA	I BETWEEN SECTION 2 AND 3, TURN LEFT TO LINIC, KHUZANI SHOPPING CENTRE, PROCEED TION, TURN RIGHT AT ROBOT, TURN RIGHT TO KUSA NEW TOWNSHIP AT KEYWAY MOTORS AD N11 AND RIGHT INTO ALLEN STREET TO JRN LEFT AT KIRKLAND STREET, TURN RIGHT
12.14	FROM MADADEN BHEKUKUPHIWA TO KWASBALI TY MUNICIPALITY C ROBOT, ENTER TURN ENTER RIGH N11, TURN RIGH VOORTREKKER MADADENI TOW	A RESTAURANT, LEFT AT EHASHINI ; AVERN, TURN LEFT AT METHODIST OFFICE, INTO IKHWEZI SECTION, TO ROAD 0483 FROM UTRECHT, OSIZW GHT ALLEN STREET AT KEYWAY MC T AT ALLEN STREET TO NEWCASTL STREET, PROCEED ACROSS TERMI NSHIP	) TO NEWCASTLE MATSHENI AMHLOPHE TO ENYOKENI SECTION 3, TU STOP TO ST JOHN CHURCH, TURN RIGHT TOWARDS CHURCH, TO CLINIC NO.1 AT SECTION 1 TO SECTIO MADADENI POLICE STATION, TURN RIGHT AT ROBC ENI TO NEWCASTLE, TURN RIGHT AT KEYWAY MOT JTORS PROCEED STRAIGHT, INTO RAILWAY STATIC E, PROCEED ON ALLEN STREET, TURN LEFT AT KIP NUS STREET ENTER APPROVED NEWCASTLE TAXI	S SHOPRITE CENTRE, RIGHT AT CLINIC NO.7, N1, TURN LEFT AT BP GARAGE, TO AMAJUBA JT, RIGHT AT INGAGANE INTERSECTION FORS TO EMABHODI, PROTECTION SERVICE NN, KARBOCHEM OFF-RAMP TURN LEFT ENTER IXLAND STREET, TURN RIGHT AT
	ENTER N11, TUF	T SAME AS ABOVE BUT AT KEYWAY N RIGHT AT ALLEN STREET TO NEV	MOTORS PROCEED STRAIGHT, TO RAILWAY STATI VCASTLE, PROCEED STRAIGHT INTO ABBOR PARK & RETURN SAME ROUTE TO MADADENI TOWNSHIP.	SUBURBS PROCEED ALONG TERMINUS
12.15	2202BR2100F500	0057624 - MADADENI TO NEWCASTLI	Ξ	
	RIGHT ENGULUE LEFT AT LOKOTI INTERSECTION, AT EYETHU MOT CENTRE ENTER CRIPPLE CENTF MAGISTRATES ( MATUKUSA NEW EMABHODINI PF VIA KADBRO VE PROCEED STRA TURN LEFT AT K RANK. RETURN	BENI OR KUSAKUSA ENTER M-SECT HWAYO BRICK & TILE SUPPLY, TUR ENTER ROAD BETWEEN SECTION 7 FORS SPARES. PROCEED STRAIGHT ROAD BETWEEN SECTION 5 MADAL E, VIA CIRCUIT OFFICE, VIA AMAJUE OFFICE, VIA MADADENI POLICE STAT / SETTLEMENT, TURN RIGHT KE'WJ/ IOCEED STRAIGHT VIA ENGINE GAR HICLE TESTING ENTER HARDWICK S IGHT, TURN LEFT KINGS HOTEL EN ISRLAND STREET, TURN RIGHT AT SAME ROUTE TO P1 SECTION7.	AMAKHULUKHULU SUPERMARKET, TURN LEFT AT ION 7, VIA EYAKHO SHOPPING COMPLEX PROCEED N RIGHT AT EKHAMDUZELIQUOR STORE ENTER L S (LO AND SECTION 6, TURN LEFT PROCEED STRAIG ON ROAD BETWEEN MADADENI HOSPITAL AND SE DENI HOSPITAL, PROCEED STRAIGHT TURN RIGHT I JA TECHNOLOGY CENTRE PROCEED STRAIGHT TURN F AY ROBOT ENTER ASIPHEPHE ROAD PROCEED ST AGE, PROCEED STRAIGHT ACROSS A WAY STOP T STREET, TURN OR PROCEED STRAIGHT, VIA VLAM (FER HARDING STREET PROCEED STRAIGHT, TURN VOORTREKKER STREET PROCEED STRAIGHT, TURN VOORTREKKER STREET PROCEED STRAIGHT TERM	STRAIGHT VIA EKHAMDUZE STORÉ, TURN ECTION PROCEED, STRAIGHT TURN RIGHT, AT HT, VIA AMAZULU HIGH SCHOOL, TURN LEFT CTION 6, TURN LEFT AT ZENZELE SHOPPING ENTER ROAD SECTION 5 AND OPEN VELD, VIA RN LEFT, VIA AMAJUBA COLLEGE, VIA RIGHT ON P483 ROAD, TO NEWCASTLE, VIA AIGHT ENTER ALBERT WESSELS DRIVE, VIA URN RIGHT AT ROBOT INTO FARADAY STREET, CRESCENT TURN RIGHT AT HARDWICK STREET LEFT. ALLEN STREET PROCEED STRAIGHT,
12.16	K2NPR32000882	OL98657 - MADADENI TO NEWCASTI	E MALL.	
	STREET, RIGHT MM1 STREET, PI PASSENGERS, F MANGOSUTHU E MDLALOSE STR MANDELA ROAD	TO MP 1, PICK AND DROP, RIGHT TO ICK UP PASSENGERS, RIGHT TO MA RIGHT TO UNNAMED STREET, PICK I 3UTHELEZI ROAD, LEFT TO PRINCE EET, LEFT TO AMAJUBA ROAD, PAS:	BHUNGANE ROAD PROCEED TO MBALENHLE TRAD ) MP1 STREET, PICK AND DROP, LEFT TO UNNAMEL D 9 (NKOSI MMJ NGUBANE), PICK UP PASSENGERS )P PASSENGERS, LEFT TO MR15 STREET, PICK UP SHINGANGE ROAD, PICK UP PASSENGERS, RIGHT S BP PETROL STATION, PASS AMAJUBA DISTRICT M KUZA, PICK AND DROP, LEFT TO N11, RIGHT TO ALL E SAME ROUTE TO MADADENI.	D STREET, PICK UP PASSENGERS, RIGHT TO , RIGHT TO UNNAMED STREET PICK UP PASSENGERS, RIGHT TO APARINCE TO NKOSI BHAMBATHA ROAD, LEFT TO DR. F IUNICIPALITY OFFICES, RIGHT TO DR.

*		transport		CAZETTE
2		transport Department:		GAZETTE
		Transport		LGKZNG47-2023-FEB
	AND AND AND AND AND AND AND AND AND AND	Province of KwaZulu-Natal		REGION: ALL
1)	Application Nur	nber: APP0151139	2)	Gazette Number: LGKZNG47-2023-FEB
3)	Applicant: EZ Z ID NO. 7501025		4)	Applicant Address: P.O BOX 60825
		ADADENI TAXI OWNERS ASSOCIATION		INGQAYIZIVELE
				MADADENI 2951
5)	Existing Licenc	e Holder: NOT APPLICABLE	6)	Existing Licence Holder Address: NOT APPLICABLE
7)	Type of applica	tion: NEW OPERATING LICENCE	8)	Operating Licence Number: NOTAVAILABLE
9)	Vehicle Type: N		10)	1 X 15 (SEATED) + 0 (STANDING)
11)	Region: AMAJU			
12.1				
	STREET, TURN	RIGHT ENTER ALLEN STREET, PROCEED TURN LEFT IUTTERNSPRUT TURN LEFT TO DUNDEE ENTER LANI	TO N11 PROCE	ENTER VOORTREKKER STREET TURN LEFT TO KIRKLAND EED STRAIGHT TURN LEFT TO R621 VIA NDH ENTER PROCEED TURN LEFT ENTER DUNDEE APPROVED TAXI RANK RETURN WITH
12.2	FROM MADADE VOORTREKKER LEFT INTO N11 INTERSECTION BP GARAGE ON STRAIGHT VIA	ROAD PROCEED STRAIGHT TURN RIGHT TO P483 RO, ENTER R34 ROAD PROCEED STRAIGHT TURN LEFT A ROAD TO VRYHEID, TURN RIGHT AT CROSS ROADS	IGHT AT ALLEN AD VIA BLAAUE AT BLOODRIVEF BEFORE ENTEF EA PROCEED S	STREET PROCEED STRAIGHT VIA ARBOR PARK SUBURB, TURN IOSCH OSIZWENI TO UTRECHT, TURN RIGHT AT UTRECHT ROAD R ENTER R33 ROAD AND R34 PROCEED STRAIGHT VIA STILWATER RING VRYHEID PROCEED ON R34 ROAD VIA VRYHEID PROCEED TRAIGHT ON R34 ENTER EMPANGENI MAIN ROAD TURN RIGHT AT
12.3	FROM NEWCAS	0057627 - NEWCASTLE TO LADYSMITH. TLE APPROVED TAXI RANK PROCEED ACROSS TERM ITER ALLEN STREET, TURN RIGHT TO N11 JOIN CRAW E ROUTE TO NEWCASTLE.	IINUS STREET I VCHAW STREE	ENTER VOORTREKKER STREET TURN LEFT AT KIRKLAND STREET, T, TURN LEFT ENTER LADYSMITH APPROVED TAXI RANK RETURN
12.4	FROM NEWCAS	N11, TURN LEFT TO HELPMEKKAR, TURN TO PETER	S ROAD, TURN	LEFT TO KIRKLAND STREET, TURN RIGHT ENTER ALLEN STREET, RIGHT TO COLENSE ROAD, TURN LEFT TO R103, ENTER RT TAXI RANK. RETURN WITH THE SAME ROUTE TO NEWCASTLE.
12.5	FROM NEWCAS STREET, TURN INDUSTRIAL, TU	RIGHT ENTER ALLEN STREET, TURN LEFT TO N11, TU	JRN LEFT TO HI	ENTER VOORTREKKER STREET, TURN LEFT TO KIRKLAND ELPMEKKAR ROAD, TURN RIGHT TO PETERS ROAD THROUGH CHURCH STREET, TURN LEFT TO EAST STREET ENTER IEWCASTLE.
12.6	MADADENI TO S FROM MADADE UTRECHT, TURI RIVER ENTER F STRAIGHT VIA E ENTER R618 RC	N RIGHT AT UTRECHT ROAD INTERSECTION ENTER R 33 AND R34 TO VRYHEID PROCEED STRAIGHT AT CR 3HEKUZULU TOWNSHIP ENTER R69 ROAD LOUWSBUF	34 ROAD PROC OSS ROADS BE RG, PROCEED S	LEFT ROAD INTERSECTION ENTER P483 ROAD, VIA OSIZWENI TO SEED STRAIGHT VIA NHLAZADELO SCHOOL, TURN LEFT AT BLOOD EFORE REACHING VRYHEID ON REACHING R34 ROAD PROCEED STRAIGHT VIA DRIEFONTEIN, VIA CORONATION, TURN RIGHT OWN PROCEED STRAIGHT ENTER NONGOMA TAXI RANK, RETURN
12.7	FROM APPROVI KIRKLAND STRE RIGHT INTO P48	EET, TURN RIGHT AT ALLEN STREET PROCEED STRAI 33 ROAD VIA OSIZWENI ROAD TO UTRECHT, TURN RIC R CROSSROAD PROCEED ACROSS R33 ROAD ENTEF	IGHT, VIA ARBO GHT AT UTRECI	NUS STREET INTO VOORTREKKER STREET, TURN LEFT AT DR PARK SUBURB, TURN LEFT ENTER N11 ROAD THEN TURN HT ROAD INTERSECTION ENTER R34 ROAD. PROCEED STRAIGHT NQUTHU APPROVED TAXI RANK DESTINATION, RETURN SAME
12.8	FROM APPROVI KIRKLAND STRE INTO P483 ROA BLOOD RIVER F	EET, TURN RIGHT AT ALLEN STREET PROCEED STRAI D VIA OSIZWENI TO UTRECHT, TURN RIGHT AT UTREC	IGHT, VIA ARBO CHT ROAD INTE ROAD TO NQUT	NUS STREET INTO VOORTREKKER STREET, TURN LEFT AT DR PARK SUBURB. TURN LEFT ENTER N11 ROAD, TURN RIGHT ERSECTION ENTER ROAD R34 ROAD. PROCEED STRAIGHT AT HU, TURN LEFT AT KWAGRACE SHOPPING CENTRE PROCEED ETURN SAME ROUTE TO NEWCASTLE.
12.9	FROM NEWCAS ACROSS TERMI PROCEED STRA TURN LEFT AT	NUS STREET, INTO VOORTREKKER STREET, TURN LE NGHT VIA ARBOR PARK SUBURBS, TURN LEFT ENTEF	EFT AT KIRKLAI R N11 ROAD PR JRN THE SAME	M NEWCASTLE TAXI RANK IN NEWCASTLE PROCEED STRAIGHT ND STREET, TURN RIGHT AT ALLAN STREET (MAIN STREET) OCEED STRAIGHT, TURN RIGHT INTO P483 PROCEED STRAIGHT ROAD TO CAVERN ROBOT, TURN LEFT AT ROBOT, ENTER P483 N ENTER R34 ROAD PROCEED.
12.10	FROM NEWCAS (MAIN STREET) OSIZWENI, UTR INTERSECTION PROCEED ON F TURN LEFT ENT	PROCEED STRAIGHT TO ARBOR PARK SUBURB TURN ECHT TURN RIGHT AT UTRECHT ROAD INTERSECTIO ENTER R33 AND R34 PROCEED STRAIGHT TO STILW/ 34 TO BHEKZULU TOWNSHIP ENTER R69 ROAD TO L ER N2 ROAD PROCEED STRAIGHT ENTER PONGOLA	N LEFT ENTER N ENTER R34 F ATER BP GARA OUWSBURG TU	URN LEFT AT KIRKLAND STREET TURN RIGHT AT ALLEN STREET N11 ROAD, PROCEED STRAIGHT TURN RIGHT INTO R483 TO ROAD PROCEED STRAIGHT TURN LEFT AT BLOODRIVER ROAD GE TURN RIGHT AT CROSS ROAD BEFORE REACHING VRYHEID JRN LEFT AT ROAD INTERSECTION ENTER R66 ROAD TO MAGUDU, TURN SAME ROUTE TO NEWCASTLE.
12.11	2202BQ2207B50	0057663 - NEWCASTLE TO UTRECHT		
				KLAND STREET AND TURN LEFT TO 31 ALLEN STREET AND TURN ECHT INTO APPROVED TAXI RANK AND RETURN BACK USING THE

		transport	GAZETTE
02		Department:	LGKZNG47-2023-FEB
		Transport	REGION: ALL
	ASIAIKUNE SANIS	Province of KwaZulu-Natal	REGION: ALL
12.12	STRAIGHT, TURI N11 ROAD PROC ROAD PROCEEL BP GARAGE PRO	N LEFT AT KIRKLAND STREET, TURN RIG CEED STRAIGHT, TURN RIGHT INTO P483 ) STRAIGHT, TURN LEFT AT BLOOD RIVE	PROCEED STRAIGHT ACROSS TERMINUS STREET INTO VOORTREKKER STREET PROCEED HT AT ALLEN STREET PROCEED STRAIGHT VIA ARBOR PARK SUBURB, TURN LEFT ENTER VIA OSIZWENI TO UTRECHT, TURN RIGHT AT UTRECHT ROAD INTERSECTION ENTER R34 R ENTER R33 ROAD AND R34 PROCEED STRAIGHT TO VRYHEID, TURN LEFT AT STILWATER PAULPIETERSBURG TURN RIGHT AT KRUGER STREET PROCEED STRAIGHT ENTER TO NEWCASTLE.
12.13	FROM MADADEN COLLEGE, MAGI KWASBALI TAVE STRAIGHT TO BI INGAGANE ROA (MATUKUSA) RC NEWCASTLE INT	STRATE OFFICE. OR FROM MADADENI L IRN (BETWEEN 2 AND 3), TURN LEFT ME P GARAGE, AMAJUBA DISTRICT MUNICI D INTERSECTION. TURN RIGHT AT THE I BOT PROCEED STRAIGHT TO RAILWAY TO ARBOR PARK TOWN HOUSES, PROCI ER STREET PROCEED ACROSS TERMIN	CASTLE N LEFT INTO BEER WHOLESALE, TURN RIGHT AT ROBOT, AND PROCEED TO AMAJUBA IBRARY, TURN RIGHT TO ROAD INTERSECTION BETWEEN SECTION 2 AND 3, TURN LEFT TO THODIST CHURCH, PROCEED TO SECTION 1 CLINIC, KHUZANI SHOPPING CENTRE, PROCEED PALITY OFFICE, IKHWEZI SECTION/POLICE STATION, TURN RIGHT AT ROBOT, TURN RIGHT TO NOBOT CROSSING INGAGANE RIVER TO MATUKUSA NEW TOWNSHIP AT KEYWAY MOTORS STATION KARBOCHEM. TURN LEFT ENTER ROAD N11 AND RIGHT INTO ALLEN STREET TO ED ON ALLEN STREET ENTER NEWCASTLE. TURN LEFT AT KIRKLAND STREET, TURN RIGHT US STREET ENTER APPROVED NEWCASTLE TAXI RANK. RETURN WITH THE SAME ROUTE TO
12.14	FROM MADADEN BHEKUKUPHIWA TO KWASBALI TY MUNICIPALITY C ROBOT, ENTER TURN ENTER RI N11, TURN RIGH VOORTREKKER MADADENI TOW	A RESTAURANT, LEFT AT EHASHINI STOI AVERN, TURN LEFT AT METHODIST CHU SFFICE, INTO IKHWEZI SECTION, TO MAE ROAD 0483 FROM UTRECHT, OSIZWENI GHT ALLEN STREET AT KEYWAY MOTOF IT AT ALLEN STREET TO NEWCASTLE, P STREET, PROCEED ACROSS TERMINUS NSHIP	NEWCASTLE SHENI AMHLOPHE TO ENYOKENI SECTION 3, TURN LEFT VODACOM CONTAINERS TO P TO ST JOHN CHURCH, TURN RIGHT TOWARDS SHOPRITE CENTRE, RIGHT AT CLINIC NO.7, RCH, TO CLINIC NO.1 AT SECTION 1 TO SECTION1, TURN LEFT AT BP GARAGE, TO AMAJUBA ADENI POLICE STATION, TURN RIGHT AT ROBOT, RIGHT AT INGAGANE INTERSECTION TO NEWCASTLE, TURN RIGHT AT KEYWAY MOTORS TO EMABHODI, PROTECTION SERVICE IS PROCEED STRAIGHT, INTO RAILWAY STATION, KARBOCHEM OFF-RAMP TURN LEFT ENTER ROCEED ON ALLEN STREET, TURN LEFT AT KIRKLAND STREET, TURN RIGHT AT STREET ENTER APPROVED NEWCASTLE TAXI RANK. RETURN WITH SAME ROUTE TO
	ENTER N11, TUP STREET ENTER	T SAME AS ABOVE BUT AT KEYWAY MO RN RIGHT AT ALLEN STREET TO NEWCA NEWCASTLE APPROVED TAXI RANK. RE	TORS PROCEED STRAIGHT, TO RAILWAY STATION, TO KARBOCHEM OFF-RAMP, TURN LEFT STLE, PROCEED STRAIGHT INTO ARBOR PARK SUBURBS PROCEED ALONG TERMINUS TURN SAME ROUTE TO MADADENI TOWNSHIP.
12.15	FROM ZENZELE FOR DEAF, TURI POLICE STATIOT TOWNSHIP, AT I AT ROBOT, PRO OFFICE, VIA KHU MADADENI POLI PROCEED STRA TEXTILE INDUST PROCEED TURN KHUZANI SHOPF	N LEFT CLINIC NO.5, SECTION5, VIA NTC N, TURN RIGHT TO INGAGANE INTERSEC KEWAY MOTORS (MATUKUSA) ROBOT TI CEED. TURN LEFT AT CLINIC 3 SECTION JZANI SHOPPING CENTER, LEFT AT BP ( CE STATION ROBOT, PROCEED STRAIG IGHT, TURN AT KEWAY MOTORS INTO A RIES OFFLOAD AND LOAD ALL AROUND I LEFT AT CLINIC 3 SECTION 3 VIA KWAS JING CENTER, LEFT AT BP GARAGE VIA	EXTILE INDUSTRY) MADADENI HOSPITAL, TURN LEFT AT THOKOZA SHOPPING CENTRE, TURN RIGHT AT SCHOOL BEKO L. P. SCHOOL, TURN LEFT OR RIGHT AMAJUBA COLLEGE, VIA MAGISTRATE OFFICE, VIA INN RIGHT AT INTERSECTION BETWEEN 5 AND 2 TOWARDS BEER WHOLESALE, TURN LEFT 3 VIA KWASIBALI TAVERN, TURN LEFT AT METHODIST, VIA SECTION I, VIA AMAJUBA DISTRICT BARAGE, VIA MAGISTRATE VIA AMAJUBA DISTRICT, VIA IKHWEZI SECTION, TURN RIGHT AT 1 TURN RIGHT INTO P483 ROAD TO MATUKUSA NEW SETTLEMENT (PICK AND DROP) SIPHEPHE ROAD PROCEED STRAIGHT ENTER ALBERT WESSELS DRIVE TO NEWCASTLE TEXTILE INDUSTRIES OR RETURN WITH SAME ROUTE TO MADADENI APPOVED TAXI RANK. BALI TAVERN, LEFT AT METHODIST, VIA SECTION 1, VIA AMAJUBA DISTRICT OFFICE, VIA WAGISTRATES OFFICE VIA AMAJUBA DISTRICT VIA IKHWEZI SECTION, RIGHT AT MADADENI I RETURN WITH SAME ROUTE TO APPROVED CHECKERS TAXI RANK.
12.16		0057624 - MADADENI TO NEWCASTLE	
	RIGHT ENGULUE LEFT AT LOKOTI INTERSECTION, AT EYETHU MOT CENTRE ENTER CRIPPLE CENTF MAGISTRATES ( MATUKUSA NEW EMABHODINI PF VIA KADBRO VE PROCEED STRA TURN LEFT AT K	3ENI OR KUSAKUSA ENTER M-SECTION HWAYO BRICK & TILE SUPPLY, TURN RIK ENTER ROAD BETWEEN SECTION 7 (LO TORS SPARES. PROCEED STRAIGHT ON ROAD BETWEEN SECTION 5 MADADENI RE, VIA CIRCUIT OFFICE, VIA AMAJUBA T DFFICE, VIA MADADENI POLICE STATION V SETTLEMENT, TURN RIGHT KEYWAY R ROCEED STRAIGHT VIA ENGINE GARAGE HICLE TESTING ENTER HARDWICK STRE IGHT, TURN LEFT KINGS HOTEL ENTER	KHULUKHULU SUPERMARKET, TURN LEFT AT THE CORNER PROCEED STRAIGHT, TURN 7, VIA EYAKHO SHOPPING COMPLEX PROCEED STRAIGHT VIA EKHAMDUZE STORE, TURN HIT AT EKHAMDUZELIQUOR STORE ENTER L SECTION PROCEED, STRAIGHT TURN RIGHT, AT AND SECTION 6, TURN LEFT PROCEED STRAIGHT, VIA AMAZULU HIGH SCHOOL, TURN LEFT ROAD BETWEEN MADADENI HOSPITAL AND SECTION 6, TURN LEFT AT ZENZELE SHOPPING HOSPITAL, PROCEED STRAIGHT TURN RIGHT ENTER ROAD SECTION 5 AND OPEN VELD, VIA ECHNOLOGY CENTRE PROCEED STRAIGHT TURN LEFT, VIA AMAJUBA COLLEGE, VIA PROCEED STRAIGHT ACROSS ROBOT, TURN RIGHT ON P483 ROAD, TO NEWCASTLE, VIA OBOT ENTER ASIPHEPHE ROAD PROCEED STRAIGHT ENTER ALBERT WESSELS DRIVE, VIA PROCEED STRAIGHT ACROSS 4 WAY STOP TURN RIGHT AT ROBOT INTO FARADAY STREET, EET, TURN OR PROCEED STRAIGHT, VIA VLAM CRESCENT TURN RIGHT AT HARDWICK STREET HARDING STREET PROCEED STRAIGHT, TURN LEFT. ALLEN STREET PROCEED STRAIGHT, RTREKKER STREET PROCEED STRAIGHT TERMINUS ENTER APPROVED NEWCASTLE TAXI
12.17	K2NPR32000882	OL98657 - MADADENI TO NEWCASTLE M	ALL.
	STREET, RIGHT MM1 STREET, PI PASSENGERS, F MANGOSUTHU E MDLALOSE STR MANDELA ROAD	TO MP 1, PICK AND DROP, RIGHT TO MF ICK UP PASSENGERS, RIGHT TO MAD 9 RIGHT TO UNNAMED STREET, PICK UP P SUTHELEZI ROAD, LEFT TO PRINCE SHIN EET, LEFT TO AMAJUBA ROAD, PASS BP	NGANE ROAD PROCEED TO MBALENHLE TRADING STORE, AND RETURN ALONG BHUNGANE 1 STREET, PICK AND DROP, LEFT TO UNNAMED STREET, PICK UP PASSENGERS, RIGHT TO NKOSI MMJ NGUBANE), PICK UP PASSENGERS, RIGHT TO UNNAMED STREET PICK UP ASSENGERS, LEFT TO MR15 STREET, PICK UP PASSENGERS, RIGHT TO APARINCE GANGE ROAD, PICK UP PASSENGERS, RIGHT TO NKOSI BHAMBATHA ROAD, LEFT TO DR. F PETROL STATION, PASS AMAJUBA DISTRICT MUNICIPALITY OFFICES, RIGHT TO DR. A, PICK AND DROP, LEFT TO N11, RIGHT TO ALLEN STREET, LEFT TO OAK STREET, LEFT TO ME ROUTE TO MADADENI.

		<b>transport</b> Department: Transport Province of KwaZulu-Natal		GAZETTE LGKZNG47-2023-FEB REGION: ALL
1)	Application Nun	<b>1ber:</b> APP0151143	2)	Gazette Number: LGKZNG47-2023-FEB
3)	Applicant: TC N ID NO. 65040453 Association: KL		4)	Applicant Address: P.O BOX 29 LADYSMITH 2900
5)	Existing Licence ID NO. NOT APP	e Holder: NOT APPLICABLE LICABLE	6)	Existing Licence Holder Address: NOT APPLICABLE
7)	Type of applicat	ion: NEW OPERATING LICENCE	8)	Operating Licence Number: NOTAVAILABLE
9) 11)	Vehicle Type: M Region: UTHUK		10)	1 X 15 (SEATED) + 0 (STANDING)
12.1	2202DH2100BF0	0051127 - ROSBOOM TO LADYSMITH / LYLEE STR	EET TAXI RANK.	
	INBOUND.			
		S SKIETDRIFT OFFLOAD AND LOAD, TURN INTO K		G ROSBOOM ROAD AND TURN LEFT INTO R103 OFFLOAD AND TO R103 AND TURN RIGHT INTO N11 AND TURN INTO LYLEE
	INBOUND.			
	B. FROM INSIMB STREET TAXI RA		JRN LEFT INTO R10	3 OFFLOAD AND LOAD AND TURN RIGHT INTO N11 INTO LYELL
	OUTBOUND.			
	ROAD AND TURI	N RIGHT INTO SKIETDRIFT ROAD AND TURN INTO	KIPOORT, OFFLOA	FT INTO LYELL STREET INTO N11 AND TURN LEFT INTO R103 AD AND LOAD ALONG KLIPOORT AND TURN INTO D367 ROAD AND I RIGHT INTO D367 OFFLOAD AND LOAD THEN PROCEED INTO

		<b>transport</b> Department: Transport Province of KwaZulu-Natal		GAZETTE LGKZNG47-2023-FEB REGION: ALL
1)	Application Nun	nber: APP0151144	2)	Gazette Number: LGKZNG47-2023-FEB
3)	Applicant: M KH ID NO. 6502215₄ Association: TU		4)	Applicant Address: P.O.BOX 139 TUGELA FERRY KWA-ZULU NATAL 3010
5)	Existing Licence ID NO. NOT APF	e Holder: NOT APPLICABLE PLICABLE	6)	Existing Licence Holder Address: NOT APPLICABLE
7)	Type of applicat	tion: NEW OPERATING LICENCE	8)	Operating Licence Number: NOTAVAILABLE
9)	Vehicle Type: M		10)	1 X 15 (SEATED) + 0 (STANDING)
11)	Region: UMZIN	YATHI		
12.1	MBANGWENI, O WITH RETIEF, T	PHATE, OPHATE, THEN TURN LEFT WITH P73 TO R7	4, THEN TURN R	A-KOPI, THEN KWAKOPI TURN RIGHT WITH P128 PASS IGHT WITH R74 STRAIGHT TO RETIEF STREET, THEN TURN LEFT TREET TO WEENEN TAXI RANK DROP OFF AND RETURN BACK
12.2	STATION, CARR		ROBOTŚ, TURN L	/ R33 PASS CWAKA, PASS POMEROY, PASS HELPMEKAAR POLICE EFT INTO WILSON STREET, TURN WITH VICTORIA STREET, THEN ITH PASSENGERS USING THE SAME ROUTE.
12.3				/ R33, TURN RIGHT INTO P1272 PASS SIVIVANENI PICK AND DROP, NI DROP OFF AND PICK UP AND RETURN USING THE SAME ROUTE
12.4				OSPITAL, PASS NGIDI PICK UP AND DROP OFF PASS CWAKA THEN /ENI AND RETURN WITH THE PASSENGERS USING THE SAME
12.5	FROM APPROVE	0052777 - TUGELA FERRY TO PIETERMARITZBURG ED TAXI RANK IN TUGELA FERRY INTO R33 PASS GF 3URG TAXI RANK, RETURN ALONG FORWARD ROUT		NEW HANOVER INTO OLD GREYTOWN ROAD INTO
12.6	FROM APPROVE			ASTLE PASS VOLKSRUST, STANDERTON PASS BALFOUR INTO IND RETURN ALONG THE FORWARD ROUTE IN RESERVE.
12.7		0052780 - TUGELA FERRY TO GREYTOWN ED TAXI RANK IN TUGELA FERRY INTO R33 ROADS,	PASS KEATES D	RIFT - INTO GREYTOWN TAXI RANK RETURN ALONG THE SAME
12.8		0052781 - TUGELA FERRY TO POMEROY ED TAXI RANK IN TUGELA FERRY INTO R33 AND PRO	DCEED TO POME	ROY TAXI RANK, RETURN ALONG THE SAME ROUTE.
12.9	FROM APPROVE			NEW HANOVER INTO OLD GREYTOWN ROAD INTO N3 DROP OFF IND LOAD PASSENGERS, RETURN ALONG THE FORWARD ROUTE

		<b>transport</b> Department: Transport Province of KwaZulu-Natal		GAZETTE LGKZNG47-2023-FEB REGION: ALL
1)	Application Nun	nber: APP0151147	2)	Gazette Number: LGKZNG47-2023-FEB
3)	Applicant: M SIT ID NO. 57030955 Association: TU		4)	Applicant Address: PRIVATE BAG X522 TUGELA FERRY 3010
5)	Existing Licence ID NO. NOT APP	e Holder: NOT APPLICABLE LICABLE	6)	Existing Licence Holder Address: NOT APPLICABLE
7)	Type of applicat	ion: NEW OPERATING LICENCE	8)	Operating Licence Number: NOTAVAILABLE
9)	Vehicle Type: M	INIBUS	10)	1 X 15 (SEATED) + 0 (STANDING)
11)	Region: UMZINY	ΆΤΗΙ		
12.1	MBANGWENI, OI WITH RETIEF, TU	PHATE, OPHATE, THEN TURN LEFT WITH P73 TO R74,	THEN TURN RI	N-KOPI, THEN KWAKOPI TURN RIGHT WITH P128 PASS GHT WITH R74 STRAIGHT TO RETIEF STREET, THEN TURN LEFT IREET TO WEENEN TAXI RANK DROP OFF AND RETURN BACK
12.2	STATION, CARR		BOTS, TURN LI	R33 PASS CWAKA, PASS POMEROY, PASS HELPMEKAAR POLICE EFT INTO WILSON STREET, TURN WITH VICTORIA STREET, THEN TH PASSENGERS USING THE SAME ROUTE.
12.3				R33, TURN RIGHT INTO P1272 PASS SIVIVANENI PICK AND DROP, II DROP OFF AND PICK UP AND RETURN USING THE SAME ROUTE
12.4				OSPITAL, PASS NGIDI PICK UP AND DROP OFF PASS CWAKA THEN ENI AND RETURN WITH THE PASSENGERS USING THE SAME
12.5	FROM APPROVE	1052777 - TUGELA FERRY TO PIETERMARITZBURG ED TAXI RANK IN TUGELA FERRY INTO R33 PASS GRE SURG TAXI RANK, RETURN ALONG FORWARD ROUTE		NEW HANOVER INTO OLD GREYTOWN ROAD INTO
12.6	FROM APPROVE			STLE PASS VOLKSRUST, STANDERTON PASS BALFOUR INTO ND RETURN ALONG THE FORWARD ROUTE IN RESERVE.
12.7		0052780 - TUGELA FERRY TO GREYTOWN ED TAXI RANK IN TUGELA FERRY INTO R33 ROADS, P/	ASS KEATES DF	RIFT - INTO GREYTOWN TAXI RANK RETURN ALONG THE SAME
12.8		0052781 - TUGELA FERRY TO POMEROY ED TAXI RANK IN TUGELA FERRY INTO R33 AND PROC	EED TO POME	ROY TAXI RANK, RETURN ALONG THE SAME ROUTE.
12.9	FROM APPROVE			NEW HANOVER INTO OLD GREYTOWN ROAD INTO N3 DROP OFF ND LOAD PASSENGERS, RETURN ALONG THE FORWARD ROUTE

		transport				76776
25		transport Department:	_		GA	ZETTE
24		Transport			LGKZI	NG47-2023-FEB
~	Statement Switz	Province of KwaZulu-Na	ital		REGIC	DN: ALL
1)	Application Nun	nber: APP0151148		2)	Gazette Number: LGKZNO	G47-2023-FEB
3)	Applicant: SN G ID NO. 68030504			4)	Applicant Address: P.O.BOX 3128	
		IPRIVER TAXI ASSOCIATION			LADYSMITH 3320	
5)	Existing Licence ID NO. NOT APP	<b>e Holder:</b> NOT APPLICABLE PLICABLE		6)	Existing Licence Holder / NOT APPLICABLE	Address:
7)	Type of applicat	ion: NEW OPERATING LICENC	E	8)	Operating Licence Numb	er: NOTAVAILABLE
9)	Vehicle Type: M	INIBUS		10)	1 X 15 (SEATED) + 0 (STA	NDING)
11)	Region: UTHUK					
12.1	FROM LYELL ST PROCEED ALON STREET, ALONG INTO HIGH STRE	IG R616, TURN LEFT INTO R74, TUF 3 WEST STREET, TURN LEFT INTO / EET, TURN RIGHT INTO SHAWATT & IT INTO R616, PROCEED ALONG R6	) LYELL STREET, ALONG LY RN LEFT INTO KINGSWAY S APPROVED TAXI RANK IN B STREET, TURN RIGHT INTO	TREET, ERGVI SOUTH	TURN RIGHT INTO SOUTH ST LLE OUTBOUND: FROM APPR STREET, TURN LEFT INTO K	OVED TAXI RANK IN BERGVILLE, INGSWAY STREET, TURN RIGHT INTO
12.2		0051118 - LADYSMITH TO NEWCAST	ΓLE.			
	INBOUND.					
	ROAD TURN INT	REET TAXI RANK TURN LEFT INTO O NEWCASTLE ROAD INTO N11 AN ET TURN RIGHT INTO NEWCASTLE	ID PROCEED ALONG NEWC	ASTLE		CRAWSHAW ROAD, CRAWSHAW NTO ATTEN STREET AND TURN INTO
	OUTBOUND.					
	NEWCASTLE RC		STLE ROAD N11 TURN RIG	HT INT	O THOMPSON ROAD ALONG 1	D ATTEN STREET, TURN RIGHT INTO FHOMPSON ROAD INTO ILLING ROAD T TAXI RANK.
12.3	2100BF2202C71	0051117 - LADYSMITH TO GREYTON	WN.			
	INBOUND.					
						N11 AND PROCEED ALONG N11 AND ANGEINI TAXI RANK IN GREYTOWN.
	OUTBOUND.					
		GENI TAXI RANK TURN RIGHT INTO RIGHT INTO R103 PROCEED ALON				
12.4		0051113 - LADYSMITH TO HARRISM	11TH.			
	INBOUND.					
	FROM LYELL ST LYELL STREET		N STREET, TURN LEFT INTO	O LYEL	L STREET, TURN RIGHT INTO	HT INTO PORT ROAD, OR FROM KING STREET, ALONG KING STREET, ROAD R103, INTO HARRISMITH TAXI
	OUTBOUND.					
		ITH TAXI RANK IN MARCHECHNIA S AD R103, INTO PORT ROAD, INTO I				
12.5	2100BF2202EN1 INBOUND.	0051111 - LYELL STREET TO ESTCO	OURT			
	FROM LYELL ST	REET TAXI RANK, TURN LEFT INTO ET, TURN LEFT INTO ESTCOURT TA		FT INTO	D LYELL STREET, TURN LEFT	INTO R103, PROCEED R103 INTO
		RT TAXI RANK, TURN LEFT INTO AL INTO LYELL STREET, ALONG LYELI				103, PROCEED ALONG R103, TURN
12.6	2100BF2207BP1	0051119 - LADYSMITH TO DUNDEE.				
	INBOUND.					
	ROAD N11 PRO AND TURN RIGH	REET TAXI RANK TURN LEFT INTO CEED ALONG NEWCASTLE ROAD N IT INTO R68 KARILANDMAN STREE AND TURN LEFT INTO DUNDEE TA)	11 AND TURN RIGHT INTO T, TURN LEFT INTO VICTOR	R602 R	OAD ELANDSLAAGTE ALONG	R602 ROAD TURN RIGHT INTO R614
	OUTBOUND.					
	R68 TURN RIGH	T INTO KARILANDMAN STREET R68 DAD N11 AND PROCEED ALONG NE ID DROP OFF AND TURN RIGHT INT	3 TURN LEFT INTO R614 AN WCASTLE ROAD N11 TURN	D PROO	CEED ALONG R614 TURN LEF NTO THOMPSON ROAD. FRO	

		transport	GAZETTE
4h		Department:	LGKZNG47-2023-FEB
		Transport	REGION: ALL
	ANNE ANNE	Province of KwaZulu-Natal	nearon. All
12.7	INBOUND FROM INTO HARRISMI ALONG MAMLOO APPROVED TAX ROAD, PROCEE	TH R103, ALONG HARRISMITH R103 ROAD, I DT STREET INTO PHUTHADITSHABA CORNE I RANK IN PHUTHADITSHABA, CORNER MAM D ALONG R527 ROAD, INTO MARCKECHNIA	TO QUEEN STREET, TURN LEFT INTO DEATE STREET, INTO HARRISMITH ROAD, TURN LEFT NTO R527 PROCEED R527, TURN LEFT INTO MOMLOOT STREET QWAQWA, PROCEED R MAMDOI STREET AND MOTEBANG STREET TAXI RANK IN QWAQWA OUTBOUND FROM NDOI STREET AND MOTEGANG STREET, INTO MAMPOI STREET, TURN RIGHT INTO R527 STREET, INTO HARRISMITH ROAD R103, PROCEED ALONG HARRISMITH R103, INTO PORT T, TURN RIGHT INTO LYELL STREET TAXI RANK
12.8	INBOUND: FROM LYELL ST R103 TURN LEF ALONG CROMP AND PROCEED OUTBOUND: FROM OSBORNI	FINTO N3 AND PROCEED ALONG AND TUR ON ROAD BACK INTO N3 PROCEED ALONG AND TURN LEFT INTO OSBORNE STREET T STREET TAXI RANK TURN LEFT INTO FIRS	STREET, TURN INTO LYELL STREET, TURN INTO N11 AND INTO R103 AND PROCEED ALONG N LEFT INTO PINETOWN OLD MAIN ROAD, TURN INTO CROMPTON ROAD AND DROP OFF N3 INTO OLD DUTCH ROAD TURN INTO ALICE STREET TURN LEFT INTO UMNGENI ROAD XXI RANK. ST AVENUE AND JOIN EPSOME ROAD INTO UMNGENI ROAD AND TURN RIGHT INTO TURN RIGHT INTO N11 TURN INTO LYELL STREET TAXI RANK.
12.9	FROM LYELL ST INTO R103, PRO TURN LEFT INTO RIGHT INTO CHI OUTBOUND: FROM PINE STR LEFT INTO BOSI	CEED ALONG R103, TURN LEFT INTO N3, PF DOOM STREET, LEFT INTO RETIEF STREE JRCH STREET, TURN RIGHT INTO OTTO LAI EET TAXI RANK, TURN LEFT INTO CHURCH HOFF STREET, INTO THE CIRCLE, PROCEEL	RG STREET, TURN LEFT INTO LYELL STREET, ALONG LYELL STREET, TURN LEFT INTO N11, ROCEED ALONG N3, TURN RIGHT INTO CHURCH STREET, TURN RIGHT INTO EAST STREET, T, TURN RIGHT INTO PIETERMARITZ STREET, TURN LEFT INTO BOSHOFF STREET, TURN NE, TURN LEFT INTO PIETERMARITZ STREET, TURN LEFT INTO PINE STREET TAXI RANK STREET, TURN LEFT INTO WEST STREET, TURN RIGHT INTO VICTORIA STREET, TURN O ALONG, TURN LEFT INTO N3 FREEWAY, PROCEED ALONG N3 FREEWAY, TURN LEFT INTO SLAUNG, TURN LEFT INTO N3 FREEWAY, ROCEED ALONG N3 FREEWAY, TURN LEFT INTO STREET, ALONG LYELL STREET, TURN RIGHT INTO LYELL STREET TAXI RANK
12.10	2202DH2202DH0	0051110 - LADYSMITH TO WEENEN.	
	INBOUND.		
	ALONG N11, INT		STREET, TURN LEFT INTO LYELL STREET, ALONG LYELL STREET, TURN LEFT INTO N11, I INTO R74, PROCEED ALONG R74, TURN LEFT INTO ANDRIES PRETORIUS STREET, TURN ET TAXI RANK IN WEENEN.
	OUTBOUND.		
		EED AND TURN RIGHT INTO R103, PROCEE	INTO BOSHOFF STREET, TURN LEFT INTO ANDRIES PRETORIOUS STREET, TURN RIGHT D INTO R103, TURN LEFT INTO N11, INTO LYELL STREET, TURN EIGHT INTO LYELL STREET
12.11	2202DH2202EN1	0051257 - LADYSMITH TO ESTCOURT.	
	INBOUND.		
		REET TAXI RANK, TURN LEFT INTO QUEEN ET, TURN LEFT INTO ESTCOURT TAXI RANK	STREET, TURN LEFT INTO LYELL STREET, TURN LEFT INTO R103, PROCEED R103 INTO .
	OUTBOUND.		
		RT TAXI RANK, TURN LEFT INTO ALEXANDR. INTO LYELL STREET, ALONG LYELL STREE	A STREET, TURN LEFT INTO HARDING STREET, INTO R103, PROCEED ALONG R103, TURN T, AND TURN RIGHT INTO LYELL STREET.

2		transport Department:		GAZETTE LGKZNG47-2023-FEB
4		Transport <b>Province of KwaZulu-Natal</b>		REGION: ALL
1)	Application Nur	nber: APP0151150	2)	Gazette Number: LGKZNG47-2023-FEB
3)	Applicant: TR M ID NO. 8407255		4)	Applicant Address: PO BOX 96
		KEZELA TAXI OWNERS ASSOCIATION		ST FAITHS PORT SHEPSTONE 4642
5)	Existing Licenc ID NO. NOT APP	e Holder: NOT APPLICABLE PLICABLE	6)	Existing Licence Holder Address: NOT APPLICABLE
7)	Type of application	tion: NEW OPERATING LICENCE	8)	Operating Licence Number: NOTAVAILABLE
9)	Vehicle Type: N	INIBUS	10)	1 X 15 (SEATED) + 0 (STANDING)
11)	Region: UGU-O	GWINI		
12.1	22067A22067A0	0052413 - ST FAITHS TO PORT SHEPSTONE		
		ED TAXI RANK IN ST FAITHS TURN INTO P68/1 AND IN NE. OFFLOAD, LOAD AND RETURN ALONG THE FOR		CEED ALONG P68/2, INTO P3-1, INTO APPROVED TAXI RANK IN N REVERSE.
12.2		0052414 - ENQANQALA TO PORT SHEPSTONE		
	ALONG P68/1, IN			921 AND AT THE T-JUNCTION, TURN RIGHT INTO P68/1. PROCEED RANK IN PORT SHEPSTONE. OFFLOAD, LOAD AND RETURN
12.3		0052415 - EMVUZANA TO PORT SHEPSTONE		
	INTO P68/2. PR			RIGHT INTO D1115 OR INTO D945 AND / OR PROCEED WITH D1115, IK IN PORT SHEPSTONE. OFFLOAD, LOAD AND RETURN ALONG
12.4	22067A22067A0	0052417 - EMVUZANA TO PORT SHEPSTONE		
	INTO P68/2, PR0			RIGHT INTOD1115 OR INTO D945 AND / OR PROCEED WITH D1115, K IN PORT SHEPSTONE. OFFLOAD, LOAD AND RETURN ALONG
12.5	22067A22067A0	0052418 - NYAMANDE TO PORT SHEPSTONE		
	JUNCTION TURI	ED TAXI RANK IN NYAMANDE INTO D859, AT THE T-JU N RIGHT INTO P68/2, PROCEED ALONG P68/2, INTO P & FORWARD ROUTE IN REVERSE.	JNCTION TURN 3-1 INTO APPRO	NTO A2899. PROCEED ALONG A2899 INTO A2900 AND AT THE T- IVED TAX RANK IN PORT SHEPSTONE. OFFLOAD, LOAD AND
12.6	22067A22067A0	0052419 - ST. FAITHS MISSION TO PORT SHEPSTONE		
	INTO APPROVE	D TAXI RANK IN PORT SHEPSTONE. OFFLOAD, LOAD		A2337, INTO A2337, INTO D1054, INTO A2331, INTO P68/2 INTO P3-1 ALONG THE FORWARD ROUTE IN REVERSE.
12.7	22067A22067A0	0052420 - MAHLOMENYAMA TO PORT SHEPSTONE		
		ED TAXI RANK IN MAHLOMENYAMA INTO A2384 INTO, JRN ALONG THE FORWARD ROUTE IN REVERSE.	P68/2, INTO P3	1, INTO APPROVED TAXI RANK IN PORT SHEPSTONE. OFFLOAD,
12.8	22067A22067A0	0052421 - NQCAZOLO TO PORT SHEPSTONE		
		TO P68/2, INTO P3-1, INTO APPROVED TAXI RANK TA		ITO D923 AT THE T-JUNCTION TURN LEFT INTO P68/1, PROCEED
		noe.		
12.9		0052422 - EMABHELENI TO PORT SHEPSTONE		
12.9	22067A22067A0	0052422 - EMABHELENI TO PORT SHEPSTONE ED TAX RANK IN EMABHELENI PROCEED ALONG D92	3, INTO D1115, I	NTO A2340 AND AT THE T-JUNCTION, TURN LEFT INTO P68/1, INTO
12.9	22067A22067A0 FROM APPROVI P68/2, INTO P3-	0052422 - EMABHELENI TO PORT SHEPSTONE ED TAX RANK IN EMABHELENI PROCEED ALONG D92	3, INTO D1115, I	
	22067A22067A00 FROM APPROVI P68/2, INTO P3- 22067A22067A00 FROM MAWULE THE T-JUNCTIO	0052422 - EMABHELENI TO PORT SHEPSTONE ED TAX RANK IN EMABHELENI PROCEED ALONG D92 I, INTO APPROVED TAXI RANK IN PORT SHEPSTONE 0052423 - MAWULENI TO PORT SHEPSTONE NI TO PORT SHEPSTONE: FROM APPROVED TAXI RA	3, INTO D1115, I . OFFLOAD, LO .NK IN MAWULE LONG P68/2 INT	NTO A2340 AND AT THE T-JUNCTION, TURN LEFT INTO P68/1, INTO
	22067A22067A0 FROM APPROVI P68/2, INTO P3- 22067A22067A0 FROM MAWULE THE T-JUNCTIO OFFLOAD, LOAE	2052422 - EMABHELENI TO PORT SHEPSTONE ED TAX RANK IN EMABHELENI PROCEED ALONG D92 , INTO APPROVED TAXI RANK IN PORT SHEPSTONE 2052423 - MAWULENI TO PORT SHEPSTONE NI TO PORT SHEPSTONE: FROM APPROVED TAXI RA N, TURN RIGHT INTO P68/1, INTO P68/2. PROCEED A	3, INTO D1115, I . OFFLOAD, LO .NK IN MAWULE LONG P68/2 INT	NTO A2340 AND AT THE T-JUNCTION, TURN LEFT INTO P68/1, INTO AD AND RETURN ALONG FORWARD ROUTE IN REVERSE. NI, INTO D859. PROCEED ALONG D859 AND PASS DWESHULU, AT
12.10	22067A22067A0 FROM APPROVI P68/2, INTO P3- 22067A22067A00 FROM MAWULE THE T-JUNCTIO OFFLOAD, LOAE 2206F12206LS10 FROM GUBHUZ, WITH N2 (TOLL	052422 - EMABHELENI TO PORT SHEPSTONE ED TAX RANK IN EMABHELENI PROCEED ALONG D92 , INTO APPROVED TAXI RANK IN PORT SHEPSTONE 0052423 - MAWULENI TO PORT SHEPSTONE NI TO PORT SHEPSTONE: FROM APPROVED TAXI RA N, TURN RIGHT INTO P68/1, INTO P68/2. PROCEED A D AND RETURN ALONG FORWARD ROUTE IN REVERS 0119263 - GUBHUZA TO DURBAN. A ON ROAD D1054 TO ITS JUNCTION WITH D924 BEC0	3, INTO D1115, I . OFFLOAD, LO/ NK IN MAWULE LONG P68/2 INT SE. DMING D923 TO IULI FREEWAY)	NTO A2340 AND AT THE T-JUNCTION, TURN LEFT INTO P68/1, INTO AD AND RETURN ALONG FORWARD ROUTE IN REVERSE. NI, INTO D859. PROCEED ALONG D859 AND PASS DWESHULU, AT O P3-1, INTO APPROVED TAXI RANK IN PORT SHEPSTONE. ITS JUNCTION WITH P68/1 BECOMING P68/2 TO ITS JUNCTION LEFT TO MOORE ROAD OFF RAMP, ALONG MOORE ROAD RIGHT
12.10	22067A22067A0 FROM APPROVI P68/2, INTO P3- 22067A22067A0 FROM MAWULE THE T-JUNCTIO OFFLOAD, LOAI 2206F12206LS10 FROM GUBHUZ. WITH N2 (TOLL INTO WARWICK RESTRICTION: F	0052422 - EMABHELENI TO PORT SHEPSTONE ED TAX RANK IN EMABHELENI PROCEED ALONG D92 , INTO APPROVED TAXI RANK IN PORT SHEPSTONE 0052423 - MAWULENI TO PORT SHEPSTONE NI TO PORT SHEPSTONE: FROM APPROVED TAXI RA N, TURN RIGHT INTO P68/1, INTO P68/2. PROCEED A 0 AND RETURN ALONG FORWARD ROUTE IN REVERS 0119263 - GUBHUZA TO DURBAN. A ON ROAD D1054 TO ITS JUNCTION WITH D924 BECK ROAD) ALONG THE N2 LEFT M4 (CHIEF ALBERT LUTH AVENUE, LEFT INTO ETNA LANE AND PROCEED TO RESTRICTED FROM PICKINGUP ON THE INRWARD JC ESTRICTED FROM SETTING DOWN ON THE OUTWA	3, INTO D1115, I OFFLOAD, LO/ NK IN MAWULE LONG P68/2 INT SE. DMING D923 TO IULI FREEWAY) THE RANK IN ET DURNEY AFTER	NTO A2340 AND AT THE T-JUNCTION, TURN LEFT INTO P68/1, INTO AD AND RETURN ALONG FORWARD ROUTE IN REVERSE. NI, INTO D859. PROCEED ALONG D859 AND PASS DWESHULU, AT O P3-1, INTO APPROVED TAXI RANK IN PORT SHEPSTONE. ITS JUNCTION WITH P68/1 BECOMING P68/2 TO ITS JUNCTION LEFT TO MOORE ROAD OFF RAMP, ALONG MOORE ROAD RIGHT
12.10	22067A22067A0 FROM APPROVI P68/2, INTO P3- 22067A22067A0 FROM MAWULE THE T-JUNCTIO OFFLOAD, LOAD 2206F12206LS10 FROM GUBHUZ WITH N2 (TOLL INTO WARWICK RESTRICTION: F DURBAN AND R INTERSECTION	0052422 - EMABHELENI TO PORT SHEPSTONE ED TAX RANK IN EMABHELENI PROCEED ALONG D92 , INTO APPROVED TAXI RANK IN PORT SHEPSTONE 0052423 - MAWULENI TO PORT SHEPSTONE NI TO PORT SHEPSTONE: FROM APPROVED TAXI RA N, TURN RIGHT INTO P68/1, INTO P68/2. PROCEED A 0 AND RETURN ALONG FORWARD ROUTE IN REVERS 0119263 - GUBHUZA TO DURBAN. A ON ROAD D1054 TO ITS JUNCTION WITH D924 BECK ROAD) ALONG THE N2 LEFT M4 (CHIEF ALBERT LUTH AVENUE, LEFT INTO ETNA LANE AND PROCEED TO RESTRICTED FROM PICKINGUP ON THE INRWARD JC ESTRICTED FROM SETTING DOWN ON THE OUTWA	3, INTO D1115, I OFFLOAD, LO/ NK IN MAWULE LONG P68/2 INT SE. DMING D923 TO IULI FREEWAY) THE RANK IN ET DURNEY AFTER	NTO A2340 AND AT THE T-JUNCTION, TURN LEFT INTO P68/1, INTO AD AND RETURN ALONG FORWARD ROUTE IN REVERSE. NI, INTO D859. PROCEED ALONG D859 AND PASS DWESHULU, AT O P3-1, INTO APPROVED TAXI RANK IN PORT SHEPSTONE. ITS JUNCTION WITH P68/1 BECOMING P68/2 TO ITS JUNCTION LEFT TO MOORE ROAD OFF RAMP, ALONG MOORE ROAD RIGHT NA LANE AND RETURN. RECEIVING THE UMTENTWENI INTERSECTION UNTIL REACHING

2	<b>transport</b> Department:         Transport         Province of KwaZulu-Natal		GAZETTE LGKZNG47-2023-FEB REGION: ALL	
)	Application Number: APP0151152	2)	Gazette Number: LGKZNG47-2023-FEB	
3)	Applicant: TR MBHELE ID NO. 8407255929084 Association: BEKEZELA TAXI OWNERS ASSOCIATION	4)	Applicant Address: PO BOX 96 ST FAITHS PORT SHEPSTONE 4642	
i)	Existing Licence Holder: NOT APPLICABLE ID NO. NOT APPLICABLE	6)	Existing Licence Holder Address: NOT APPLICABLE	
')	Type of application: NEW OPERATING LICENCE	8)	Operating Licence Number: NOTAVAILABLE	
))  1)	Vehicle Type: MINIBUS Region: UGU-OGWINI	10)	1 X 15 (SEATED) + 0 (STANDING)	
, 2.1	22067A22067A00052413 - ST FAITHS TO PORT SHEPSTONE			
	FROM APPROVED TAXI RANK IN ST FAITHS TURN INTO P68/1 AND PORT SHEPSTONE. OFFLOAD, LOAD AND RETURN ALONG THE FO			
2.2	22067A22067A00052414 - ENQANQALA TO PORT SHEPSTONE		-	
	FROM APPROVED TAXI RANK IN ENQANQALA TURN INTO D921, PF ALONG P68/1, INTO P68/2. PROCEED ALONG P68/2, INTO P3-1 INTO ALONG THE FORWARD ROUTE IN REVERSE.			
2.3	22067A22067A00052415 - EMVUZANA TO PORT SHEPSTONE			
	FROM APPROVED TAXI RANK IN EMVUZANA INTO A2366 AT THE T-JUNCTION TURN RIGHT INTO D1115 OR INTO D945 AND / OR PROCEED WITH D1115, INTO P68/2. PROCEED ALONG INTO P68/2, INTO P3-1, INTO AN APPROVED TAXI RANK IN PORT SHEPSTONE. OFFLOAD, LOAD AND RETURN ALONG THE FORWARD ROUTE IN REVERSE.			
2.4	22067A22067A00052417 - EMVUZANA TO PORT SHEPSTONE			
	FROM APPROVED TAXI RANK IN EMVUZANA INTO A2366 AT THE T- INTO P68/2, PROCEED ALONG INTO P68/2, INTO P3-1, INTO AN APP THE FORWARD ROUTE IN REVERSE.	JUNCTION TURN PROVED TAXI RAN	RIGHT INTOD1115 OR INTO D945 AND / OR PROCEED WITH D1115, IK IN PORT SHEPSTONE. OFFLOAD, LOAD AND RETURN ALONG	
2.5	22067A22067A00052418 - NYAMANDE TO PORT SHEPSTONE			
	FROM APPROVED TAXI RANK IN NYAMANDE INTO D859, AT THE T- JUNCTION TURN RIGHT INTO P68/2, PROCEED ALONG P68/2, INTO RETURN ALONG FORWARD ROUTE IN REVERSE.	JUNCTION TURN P3-1 INTO APPRO	INTO A2899. PROCEED ALONG A2899 INTO A2900 AND AT THE T- OVED TAX RANK IN PORT SHEPSTONE. OFFLOAD, LOAD AND	
2.6	22067A22067A00052419 - ST. FAITHS MISSION TO PORT SHEPSTON FROM APPROVED TAXI RANK IN ST. FAITHS MISSION TURN RIGHT			
	INTO APPROVED TAXI RANK IN PORT SHEPSTONE. OFFLOAD, LO			
2.7	22067A22067A00052420 - MAHLOMENYAMA TO PORT SHEPSTONE			
	FROM APPROVED TAXI RANK IN MAHLOMENYAMA INTO A2384 INT LOAD AND RETURN ALONG THE FORWARD ROUTE IN REVERSE.	O, P68/2, INTO P3	-1, INTO APPROVED TAXI RANK IN PORT SHEPSTONE. OFFLOAD,	
2.8	22067A22067A00052421 - NQCAZOLO TO PORT SHEPSTONE			
	APPROVED TAXI RANK IN NQCAZOLO PROCEED ALONG D933 ROA ALONG P68/1 INTO P68/2, INTO P3-1, INTO APPROVED TAXI RANK T ROUTE IN REVERSE.			
2.9	22067A22067A00052422 - EMABHELENI TO PORT SHEPSTONE			
	FROM APPROVED TAX RANK IN EMABHELENI PROCEED ALONG D P68/2, INTO P3-1, INTO APPROVED TAXI RANK IN PORT SHEPSTON			
2.10	22067A22067A00052423 - MAWULENI TO PORT SHEPSTONE			
	FROM MAWULENI TO PORT SHEPSTONE: FROM APPROVED TAXI F THE T-JUNCTION, TURN RIGHT INTO P68/1, INTO P68/2. PROCEED OFFLOAD, LOAD AND RETURN ALONG FORWARD ROUTE IN REVE	ALONG P68/2 INT		
2.11	2206F12206LS10119263 - GUBHUZA TO DURBAN.			
	FROM GUBHUZA ON ROAD D1054 TO ITS JUNCTION WITH D924 BE WITH N2 (TOLL ROAD) ALONG THE N2 LEFT M4 (CHIEF ALBERT LU INTO WARWICK AVENUE, LEFT INTO ETNA LANE AND PROCEED TO	THULI FREEWAY)	LEFT TO MOORE ROAD OFF RAMP, ALONG MOORE ROAD RIGHT	
	RESTRICTION: RESTRICTED FROM PICKINGUP ON THE INRWARD OUTBAN AND RESTRICTEDE FROM SETTING DOWN ON THE OUTWINTERSECTION.			
2.12	2206LS22067A10052412 - ST WILLIAMS TO PORT SHEPSTONE			

		<b>transport</b> Department: Transport Province of KwaZulu-Natal		GAZETTE LGKZNG47-2023-FEB REGION: ALL
1)	Application Nun	<b>ber:</b> APP0151154	2)	Gazette Number: LGKZNG47-2023-FEB
3)	Applicant: TR M ID NO. 84072559 Association: BE		4)	Applicant Address: PO BOX 96 ST FAITHS PORT SHEPSTONE 4642
5)	Existing Licence ID NO. NOT APP	Beneficial Holder: NOT APPLICABLE	6)	Existing Licence Holder Address: NOT APPLICABLE
7)	Type of applicat	ion: NEW OPERATING LICENCE	8)	Operating Licence Number: NOTAVAILABLE
9)	Vehicle Type: M	INIBUS	10)	1 X 15 (SEATED) + 0 (STANDING)
11)	Region: UGU-O	GWINI	-	
12.1	22067A22067A00	0052413 - ST FAITHS TO PORT SHEPSTONE		
		ED TAXI RANK IN ST FAITHS TURN INTO P68/1 AND IN NE. OFFLOAD, LOAD AND RETURN ALONG THE FOR		CEED ALONG P68/2, INTO P3-1, INTO APPROVED TAXI RANK IN IN REVERSE.
12.2	22067A22067A00	052414 - ENQANQALA TO PORT SHEPSTONE		
	ALONG P68/1, IN	ED TAXI RANK IN ENQANQALA TURN INTO D921, PRO ITO P68/2. PROCEED ALONG P68/2, INTO P3-1 INTO A RWARD ROUTE IN REVERSE.	CEED ALONG D	921 AND AT THE T-JUNCTION, TURN RIGHT INTO P68/1. PROCEED I RANK IN PORT SHEPSTONE. OFFLOAD, LOAD AND RETURN
12.3	22067A22067A00	0052415 - EMVUZANA TO PORT SHEPSTONE		
	INTO P68/2. PRO			RIGHT INTO D1115 OR INTO D945 AND / OR PROCEED WITH D1115, NK IN PORT SHEPSTONE. OFFLOAD, LOAD AND RETURN ALONG
12.4	22067A22067A00	0052417 - EMVUZANA TO PORT SHEPSTONE		
	INTO P68/2, PRC	ED TAXI RANK IN EMVUZANA INTO A2366 AT THE T-JU ICEED ALONG INTO P68/2, INTO P3-1, INTO AN APPR ROUTE IN REVERSE.	JNCTION TURN OVED TAXI RAN	RIGHT INTOD1115 OR INTO D945 AND / OR PROCEED WITH D1115, IK IN PORT SHEPSTONE. OFFLOAD, LOAD AND RETURN ALONG
12.5	22067A22067A00	0052418 - NYAMANDE TO PORT SHEPSTONE		
	JUNCTION TURN	ED TAXI RANK IN NYAMANDE INTO D859, AT THE T-JU I RIGHT INTO P68/2, PROCEED ALONG P68/2, INTO P FORWARD ROUTE IN REVERSE.	JNCTION TURN 3-1 INTO APPRO	INTO A2899. PROCEED ALONG A2899 INTO A2900 AND AT THE T- DVED TAX RANK IN PORT SHEPSTONE. OFFLOAD, LOAD AND
12.6	22067A22067A00	0052419 - ST. FAITHS MISSION TO PORT SHEPSTONE		
	INTO APPROVED	D TAXI RANK IN PORT SHEPSTONE. OFFLOAD, LOAD		A2337, INTO A2337, INTO D1054, INTO A2331, INTO P68/2 INTO P3-1 ALONG THE FORWARD ROUTE IN REVERSE.
12.7	22067A22067A00	0052420 - MAHLOMENYAMA TO PORT SHEPSTONE		
	LOAD AND RETU	JRN ALONG THE FORWARD ROUTE IN REVERSE.	, P68/2, INTO P3	-1, INTO APPROVED TAXI RANK IN PORT SHEPSTONE. OFFLOAD,
12.8	22067A22067A00	0052421 - NQCAZOLO TO PORT SHEPSTONE		
		TO P68/2, INTO P3-1, INTO APPROVED TAXI RANK TA		NTO D923 AT THE T-JUNCTION TURN LEFT INTO P68/1, PROCEED RT SHEPSTONE. OFFLOAD, LOAD AND RETURN ALONG FORWARD
12.9	22067A22067A00	052422 - EMABHELENI TO PORT SHEPSTONE		
				NTO A2340 AND AT THE T-JUNCTION, TURN LEFT INTO P68/1, INTO AD AND RETURN ALONG FORWARD ROUTE IN REVERSE.
12.10	,	052423 - MAWULENI TO PORT SHEPSTONE		
	THE T-JUNCTION		LONG P68/2 INT	NI, INTO D859. PROCEED ALONG D859 AND PASS DWESHULU, AT O P3-1, INTO APPROVED TAXI RANK IN PORT SHEPSTONE.
12.11	2206F12206LS10	119263 - GUBHUZA TO DURBAN.		
	WITH N2 (TOLL F		IULI FREEWAY)	ITS JUNCTION WITH P68/1 BECOMING P68/2 TO ITS JUNCTION LEFT TO MOORE ROAD OFF RAMP, ALONG MOORE ROAD RIGHT INA LANE AND RETURN.
				RECEIVING THE UMTENTWENI INTERSECTION UNTIL REACHING FTER LEAVING DURBAN UNTIL PASSING UMTETWENI
12.12	2206LS22067A10	052412 - ST WILLIAMS TO PORT SHEPSTONE		
				D923. PROCEED ALONG D923 INTO P68/1. PROCEED ALONG P68/1 D, LOAD AND RETURN ALONG THE FORWARD ROUTE IN REVERSE

		transport		GAZETTE
0		Department:		LGKZNG47-2023-FEB
		Transport		REGION: ALL
	SAN <sup>R</sup>	Province of KwaZulu-Natal		
1)	Application Nur	nber: APP0151155	2)	Gazette Number: LGKZNG47-2023-FEB
3)	Applicant: VR S ID NO. 59120852		4)	Applicant Address: PO BOX 2372
		IPRIVER TAXI ASSOCIATION		LADYSMITH
				3370
5)	Existing Licence ID NO. NOT APP		6)	Existing Licence Holder Address: NOT APPLICABLE
7)	Type of applicat	tion: NEW OPERATING LICENCE	8)	Operating Licence Number: NOTAVAILABLE
9)	Vehicle Type: M	IINIBUS	10)	1 X 15 (SEATED) + 0 (STANDING)
11)	Region: UTHUK	ELA		
12.1		0051115 - LADYSMITH TO BERGVILLE INBOUND: BEET TAXI BANK TUBN LEET INTO LYELL STBEET, ALONG	I YELLS	TREET, TURN LEFT INTO N11, ALONG N11, TURN RIGHT INTO R616,
	PROCEED ALON	NG R616, TURN LEFT INTO R74, TURN LEFT INTO KINGSWA	Y STREE	T, TURN RIGHT INTO SOUTH STREET, TURN LEFT INTO WEST ILLE OUTBOUND: FROM APPROVED TAXI RANK IN BERGVILLE,
	INTO HIGH STR	EET, TURN RIGHT INTO SHAWATT STREET, TURN RIGHT IN	TO SOUT	LEE GOTBOUND. I THIN ALT NOULD HAN THIN THE TRUNCELL, INTO LEFT INTO N11, INTO LYELL STREET, TURN RIGHT INTO LYELL
	STREET TAXI R	ANK	00, 10111	
12.2	2100BF2100F510	0051118 - LADYSMITH TO NEWCASTLE.		
	INBOUND.			
	ROAD TURN INT	REET TAXI RANK TURN LEFT INTO QUEEN STREET, TURN O NEWCASTLE ROAD INTO N11 AND PROCEED ALONG NE EET TURN RIGHT INTO NEWCASTLE RANK INTO TERMINUS	WCASTL	LL STREET, TURN LEFT INTO CRAWSHAW ROAD, CRAWSHAW E ROAD N11 AND TURN LEFT INTO ATTEN STREET AND TURN INTO
	OUTBOUND.			
	NEWCASTLE RC		RIGHT IN	ND STREET, TURN RIGHT INTO ATTEN STREET, TURN RIGHT INTO TO THOMPSON ROAD ALONG THOMPSON ROAD INTO ILLING ROAD IAW ROAD INTO LYELL STREET TAXI RANK.
12.3	2100BF2202C71	0051117 - LADYSMITH TO GREYTOWN.		
	INBOUND.			
				LL STREET, TURN LEFT INTO N11 AND PROCEED ALONG N11 AND ELL STREET, TURN INTO UMHLANGEINI TAXI RANK IN GREYTOWN.
	OUTBOUND.			
				MUDEN ROAD AND PROCEED ALONG MUDEN ROAD AND TURN I AND PROCEED ALONG N11, TURN INTO LYELL STREET TAXI
12.4	2100BF2202DH0	0051113 - LADYSMITH TO HARRISMITH.		
	INBOUND.			
	FROM LYELL ST LYELL STREET	TAXI RANK, TURN LEFT INTO QUEEN STREET, TURN LEFT I	NTO LYE	O KEATES STREET, TURN RIGHT INTO PORT ROAD, OR FROM LL STREET, TURN RIGHT INTO KING STREET, ALONG KING STREET, IOAD R103 INTO HARRISMITH ROAD R103, INTO HARRISMITH TAXI
	OUTBOUND.			
	FROM HARRISM	IITH TAXI RANK IN MARCHECHNIA STREET CORNER. GARV	ODE STR	EET, INTO HARRISMITH STREET ROAD R103, PROCEED ALONG
	HARRISMITH RC	DAD R103, INTO PORT ROAD, INTO KING STREET, ALONG K		
12.5	INBOUND. FROM LYELL ST	0051111 - LYELL STREET TO ESTCOURT 'REET TAXI RANK, TURN LEFT INTO QUEEN STREET, TURN ET, TURN LEFT INTO ESTCOURT TAXI RANK.	LEFT INT	O LYELL STREET, TURN LEFT INTO R103, PROCEED R103 INTO
		RT TAXI RANK, TURN LEFT INTO ALEXANDRA STREET, TUR INTO LYELL STREET, ALONG LYELL STREET, AND TURN RI		NTO HARDING STREET, INTO R103, PROCEED ALONG R103, TURN D LYELL STREET TAXI RANK.
12.6	2100BF2202EV10051116 - LADYSMITH/EMNAMBITHI TO WINTERTON FROM LYELL STREET TAXI RANK TURN LEFT INTO QUEEN STREET, TURN LEFT INTO LYELL STREET, TURN LEFT INTO N11 AND PROCEED ALONG N11, TURN RIGHT INTO R616 PROCEED ALONG R616 TURN LEFT INTO WINTERTON ROAD R616 PROCEED AND TURN LEFT INTO R74 AND TURN RIGHT INTO WINTERTON TAXI RANK.			
		ON TAXI RANK TURN LEFT INTO R74, TURN RIGHT INTO R6 O N11 AND PROCEED ALONG N11 AND TURN INTO LYELL S		EED ALONG R600 TURN RIGHT INTO R616 TURN LEFT INTO R103 NTIL THE TAXI RANK.

		transport	GAZETTE
Q		Department:	LGKZNG47-2023-FEB
		Transport	BEGION: ALL
	AAAAAAAAAA SAAAA	Province of KwaZulu-Natal	REGION: ALL
12.7	2100BF2207BP1	0051119 - LADYSMITH TO DUNDEE.	
	INBOUND.		
	ROAD N11 PRO AND TURN RIGH	CEED ALONG NEWCASTLE ROAD N11 AND TURN	ET, TURN INTO LYELL STREET, TURN INTO CRAWSHAW ROAD INTO NEWCASTLE RIGHT INTO R602 ROAD ELANDSLAAGTE ALONG R602 ROAD TURN RIGHT INTO R614 INTO VICTORIA STREET, TURN LEFT INTO SMITH STREET AND PROCEED ALONG
	OUTBOUND.		
	R68 TURN RIGH	T INTO KARILANDMAN STREET R68 TURN LEFT I DAD N11 AND PROCEED ALONG NEWCASTLE RO ID DROP OFF AND TURN RIGHT INTO ALFRED ST	URN INTO SMITH STREET, AND RIGHT INTO VICTORIA STREET R68. VICTORIA STREET NTO R614 AND PROCEED ALONG R614 TURN LEFT INTO R602. TURN LEFT INTO AD N11 TURN LEFT INTO THOMPSON ROAD. FROM THOMPSON ROAD TURN INTO REET PROCEED ALONG ALFRED STREET AND TURN LEFT INTO CRAWSHAW ROAD
12.8	INBOUND FROM INTO HARRISMI ALONG MAMLO APPROVED TAX ROAD, PROCEE	TH R103, ALONG HARRISMITH R103 ROAD, INTO DT STREET INTO PHUTHADITSHABA CORNER M/ I RANK IN PHUTHADITSHABA, CORNER MAMDOI	JEEN STREET, TURN LEFT INTO DEATE STREET, INTO HARRISMITH ROAD, TURN LEFT R527 PROCEED R527, TURN LEFT INTO MOMLOOT STREET QWAQWA, PROCEED MDOI STREET AND MOTEBANG STREET TAXI RANK IN QWAQWA OUTBOUND FROM STREET AND MOTEGANG STREET, INTO MAMPOI STREET, TURN RIGHT INTO R527 ET, INTO HARRISMITH ROAD R103, PROCEED ALONG HARRISMITH R103, INTO PORT IN RIGHT INTO LYELL STREET TAXI RANK
12.9	INBOUND: FROM LYELL ST R103 TURN LEF ALONG CROMP AND PROCEED OUTBOUND: FROM OSBORN	T INTO N3 AND PROCEED ALONG AND TURN LEF TON ROAD BACK INTO N3 PROCEED ALONG N3 I AND TURN LEFT INTO OSBORNE STREET TAXI R E STREET TAXI RANK TURN LEFT INTO FIRST AV	ET, TURN INTO LYELL STREET, TURN INTO N11 AND INTO R103 AND PROCEED ALONG T INTO PINETOWN OLD MAIN ROAD, TURN INTO CROMPTON ROAD AND DROP OFF NTO OLD DUTCH ROAD TURN INTO ALICE STREET TURN LEFT INTO UMNGENI ROAD ANK. ENUE AND JOIN EPSOME ROAD INTO UMNGENI ROAD AND TURN RIGHT INTO N RIGHT INTO N11 TURN INTO LYELL STREET TAXI RANK.
12.10	FROM LYELL ST INTO R103, PRO TURN LEFT INTO RIGHT INTO CH OUTBOUND: FROM PINE STF	CEED ALONG R103, TURN LEFT INTO N3, PROCE D BOOM STREET, LEFT INTO RETIEF STREET, TU JRCH STREET, TURN RIGHT INTO OTTO LANE, T	ET, TURN LEFT INTO LYELL STREET, ALONG LYELL STREET, TURN LEFT INTO N11, ED ALONG N3, TURN RIGHT INTO CHURCH STREET, TURN RIGHT INTO EAST STREET, RN RIGHT INTO PIETERMARITZ STREET, TURN LEFT INTO BOSHOFF STREET, TURN JRN LEFT INTO PIETERMARITZ STREET, TURN LEFT INTO PINE STREET TAXI RANK STREET, TURN LEFT INTO WEST STREET, TURN RIGHT INTO VICTORIA STREET, TURN NG, TURN LEFT INTO N3 FREEWAY, PROCEED ALONG N3 FREEWAY, TURN LEFT INTO
	COLENSO, OFF	JOIN R103, PROCEED ALONG N11, INTO LYELL S	TREET, ALONG LYELL STREET, TURN RIGHT INTO LYELL STREET TAXI RANK
12.11	INBOUND. FROM LYELL ST ALONG N11, INT		EET, TURN LEFT INTO LYELL STREET, ALONG LYELL STREET, TURN LEFT INTO N11, O R74, PROCEED ALONG R74, TURN LEFT INTO ANDRIES PRETORIUS STREET, TURN AXI RANK IN WEENEN.
	OUTBOUND.		
		EED AND TURN RIGHT INTO R103, PROCEED IN	BOSHOFF STREET, TURN LEFT INTO ANDRIES PRETORIOUS STREET, TURN RIGHT O R103, TURN LEFT INTO N11, INTO LYELL STREET, TURN EIGHT INTO LYELL STREET

		<b>transport</b> Department: Transport Province of KwaZulu-Natal		GAZETTE LGKZNG47-2023-FEB REGION: ALL
1)	Application Nun	<b>1ber:</b> APP0151156	2)	Gazette Number: LGKZNG47-2023-FEB
3)	Applicant: TM Z ID NO. 74102656 Association: WA		4)	Applicant Address: C2062 INGCO STREET EZAKHENI 3381
5)	Existing Licence ID NO. NOT APF	• Holder: NOT APPLICABLE ·LICABLE	6)	Existing Licence Holder Address: NOT APPLICABLE
7)	Type of applicat	ion: NEW OPERATING LICENCE	8)	Operating Licence Number: NOTAVAILABLE
9)	Vehicle Type: M	INIBUS	10)	1 X 15 (SEATED) + 0 (STANDING)
11)	Region: UTHUK	ELA		
12.1	2202DH2202DH00055744 - WAAIHOEK TO LADYSMITH FROM WAAIHOEK NOQHAZA, TO HELPMEKAAR ROAD N11, CRAWSHAW, LYLLE STREET, TURN TO PLAZA TAXI RANK (DROP OFF ONLY), BACK TO LYLLE STREET, TO ILLING ROAD TAXI RANK AND RETURN ALONG THE SAME ROUTE. ALTERNATIVE :FROM WAAIHOEK NOQHAZA, TO HELPMEKAAR, TO SHEPSTONE ROAD, TURN LEFT TO FAIRDOUGH STREET, TURN RIGHT TO HYDE STREET INTO C.F.C.C, BACK TO HYDE STREET AND FAIRDOUGH STREET, LEFT TO EGERTON STREET, RIGHT DIAMANA STREET, CONVENT STREET TURN RIGHT TO MURCHISON STREET, TURN LEFT TO ALEXANDRA STREET AND CROSS MURCHISON TO PORT ROAD, LEFT TO BATTERY STREET , TO HOSPITAL BACK TO ILLING ROAD TAXI RANK AND RETURN ALONG THE SAME ROUTE. (ONLY DROP OFF).			
12.2	FROM EKUVUKE	2207DB2202DH10055741 - EKUVUKENI TO LADYSMITH FROM EKUVUKENI, TO WAAIHOEK, NOQHAZA, FITTY PARK TO HELPMEKAAR ROAD, STRAIGHT TO CRAWSHAW STREET TO LYLLE STREET, TURN LEFT TO PLAZA RANK (DROP OFF), AND BACK TO LYLLE STREET, TO ILLING STREET TAXI RANK AND RETURN ALONG THE SAME ROUTE.		
12.3	EZIHLABATHINI, VAALKOP, SPAN N11, STRAIGHT ILLING ROAD TA ALTERNATIVE: F SGWEJE SECON EKUVUKENI, TO	TURN LEFT TO HELPMEKAAÅ ROAD, SGWÉJE SEC IDIKRONI, BACK TO HELPMEKAAR ROAD TO EKUVU TO CRAWSHAW STREET, TO LYLLE STREET TURN XI RANK AND RETURN. ROM UITVAL TAXI RANK, ESAMBANENI P361, DOUC IDARY SCHOOL BACK TO HELPMEKAAR ROAD, TUF WAAIHOEK NOQHAZA, FITTY PARK, BACK TO HELF	CONDARY SCHOO JKENI TO WAAIHO LEFT TO PLAZA T GLAS MAWENI HIO RN LEFT TO SOM PMEKAAR ROAD,	2, THOLENI, SLANFORD DOUGLAS, MAHWENI HIGH SCHOOL, DL BACK TO HELPMEKAAR ROAD TURN LEFT TO SOMSHOEK DEK NOGHAZA, FITTY PARK, BACK TO HELMEKAAR ROAD, JOIN AXI RANK (DROP OFF AND PICK UP), BACK LYLLE STREET TO GH SCHOOL, EZIHLABATHINI, TURN LEFT TO HELPMEKAAR ROAD, SHOEK, SPANDITHON, BACK TO HELPMEKAAR ROAD, TO STEDVILLE (DROP OFF AND PICK UP), STRAIGHT TO CRAWSHAW BACK TO LYLLE STREET TO ILLINGS ROAD TAXI RANK AND

	I Start I	<b>transport</b> Department: Transport Province of KwaZulu-Natal		GAZETTE LGKZNG47-2023-FEB REGION: ALL
1)	Application Numb	er: APP0151160	2)	Gazette Number: LGKZNG47-2023-FEB
3)	Applicant: NI HLA ID NO. 510830054 Association: BER		4)	Applicant Address: P.O BOX 397 BERGVILLE 3350
5)	Existing Licence I ID NO. NOT APPL	Holder: NOT APPLICABLE ICABLE	6)	Existing Licence Holder Address: NOT APPLICABLE
7)	Type of application	n: NEW OPERATING LICENCE	8)	Operating Licence Number: LGKZN0303000426
9)	Vehicle Type: MIN	IIBUS	10)	1 X 15 (SEATED) + 0 (STANDING)
11)	Region: UTHUKEI	A		
12.1	FROM DUKUZA TA	7607 - DUKUZA TO BERGVILLE XI RANK, TURN LEFT TO D1377, TURN RIGHT T ATHAM ROAD, LEFT TO WEST STREET, LEFT T		TO D1375, TURN RIGHT TO P304, TURN LEFT TO KINGSWAY, AND RANK AND RETURN.

		transport		GAZETTE
Z	TOTAL SECTION	Transport Province of KwaZulu-Natal		REGION: ALL
1)	Application Nun	nber: APP0151161	2)	Gazette Number: LGKZNG47-2023-FEB
3)	Applicant: EN N ID NO. 62010804 Association: HL		4)	Applicant Address: PO BOX 154 HLUHLUWE 3960
	Existing Licence ID NO. NOT APP	Holder: NOT APPLICABLE	6)	Existing Licence Holder Address: NOT APPLICABLE
7)	Type of applicat	ion: NEW OPERATING LICENCE	8)	Operating Licence Number: NOTAVAILABLE
	Vehicle Type: M Region: UMKHA		10)	1 X 15 (SEATED) + 0 (STANDING)
12.1	FROM HLUHLUW ROAD, PASS EM PLAZA, PROCEE	ELO, BETHAL, KINROSS, LEANDRA, TURN LEFT ONTO R	29 ROAD, TU TURN LEFT (	AD, PASS MKUZE, PONGOLA, PIET RETIEF, PROCEED ONTO R29 JRN RIGHT ONTO N17 ROAD, PASS SPRINGS, BRAKPAN TOLL ONTO N17 ROAD PASS CLEVELAND, TURN LEFT ONTO RISSIK T, ENTERING PARK CITY RANK AND RETURN.
12.2	2207TM1205GJ1	0146453 - HLUHLUWE TO GAUTENG		
	ROAD, PASS EM PLAZA, PROCEE STREET, TURN F	ELO, BETHAL, KINROSS, LEANDRA, TURN LEFT ONTO R D AND PASS GERMISTON, TURN LEFT ONTO N3 ROAD, RIGHT ONTO DEVILLIERS STREET, LEFT ONTO WANDEF	29 ROAD, TU TURN LEFT (	AD, PASS MKUZE, PONGOLA, PIET RETIEF, PROCEED ONTO R29 JRN RIGHT ONTO N17 ROAD, PASS SPRINGS, BRAKPAN TOLL ONTO N17 ROAD PASS CLEVELAND, TURN LEFT ONTO RISSIK T, ENTERING PARK CITY RANK AND RETURN
12.3	FROM HLUHLUW AND TURN RIGH LEFT ONTO P475	T ONTO P475 ROAD PASS ZIEUNDENI SCHOOL NGOOD	INI AREA, EZ	GE FARM AND CROSS N2 ROAD PASS TREE LODGE KWASIMOLO IBAYENI TRIBAL, PASS KWESAMATHONGA, KWATEBA AND TURN DRE CROSS WELA RIVER AND INZIMANENI RIVER PROCEED PASS
12.4	FROM HLUHLUW TURN LEFT ONT ONTO 258 ROAD	O R66 ROAD, GINGINDLOVU PROCEED TO DOKODWENI	, TURN RIGH D R74 ROAD,	EMPANGENI RAIL, DLANGEZWA, ON R102 ROAD PASS MTHUNZINI IT ONTO N2 ROAD, TURN LEFT TO TUGELA PLAZA AND RIGHT TURN RIGHT ONTO D233 ROAD, PROCEED ONTO R102 ROAD, DAD, PASS M43 ROAD TONGAAT.
12.5	2207TM2206LS10	0146451 - HLUHLUWE TO DURBAN		
	TURN LEFT ONT ONTO 258 ROAD PASS ESHAKA V	O R66 ROAD, GINGINDLOVU PROCEED TO DOKODWENI MADADENI, PROCEED TO N2 ROAD, TURN RIGHT ONTO	, TURN RIGH D R74 ROAD,	EMPANGENI RAIL, DLANGEZWA, ON R102 ROAD PASS MTHUNZINI IT ONTO N2 ROAD, TURN LEFT TO TUGELA PLAZA AND RIGHT TURN RIGHT ONTO D233 ROAD, PROCEED ONTO R102 ROAD, DAD, PASS M43 ROAD TONGAAT, TURN LEFT ONTO M41 ROAD,
12.6		0051954 - HLUHLUWE TO MTUBATUBA		
				N LEFT ONTO N2 ROAD, PASS BUSHLANDS AREA, MFEKAYI, BA TOWN TAXI RANK AND RETURN USING THE SAME ROUTE.
12.7	2207TM22074410	0146449 - HLUHLUWE TO MTUBATUBA.		
12.8	CHARTERS CRE		O MTUBATUE	N LEFT ONTO N2 ROAD, PASS BUSHLANDS AREA, MFEKAYI, BA TOWN TAXI RANK AND RETURN USING THE SAME ROUTE.
	FROM HLUHLUW ZIFUNDENI NGO	VE TURN RIGHT TO R22 ROAD PASS MKONGE FARM ANI	D CROSS N2 UKANE ARE/	ROAD PASS TREE LODGE TURN RIGHT ONTO P475 ROAD PASS A CROSS IWELA RIVER AND PROCEED TURN RIGHT ONTO R618 BANK AND RETURN TO THE SAME ROUTE.
12.9	2207TM22077Z10	0146452 - HLUHLUWE TO MKUZE		
	TO MKHUZE TAX	KI RANK AND BACK	ROAD, PASS	S NGWENI, MHLOSINGA, BAYALA, TURN RIGHT ONTO ROAD
12.10				
				AY TURN RIGHT & PROCEED ONTO R22 ROAD. PASS FALSE BAY, D R22 ROAD TO MBAZWANE TAXI RANK AND RETURN TO THE
12.11			ROAD, PASS	S NGWENI, MHLOSINGA, BAYALA, TURN RIGHT ONTO TO MKHUZE
12.12	2207TM2207TM0	0051960 - CHARTER SERVICE		
10.10			ONLY. NO P	ICKING UP OR SETTING DOWN OF PASSENGERS EN ROUTE.
12.13	FROM NHLWATH		TO R22 ROAD	HONGA TURN ONTO P475 PASS ZIBAYENI TRIBAL, NGODINI AREA D PASS SIMOLO AREA TREE LODGE UMZINENE RIVER AND CROSS URN.
12.14		0146462 - MNQOBOKAZI TO HLUHLUWE TAXI RANK		
		KAZI INTO R22 ROAD PASS KWAGIBA SCHOOL, EMADOL S FARM, FALSE BAY TO HLUHLUWE TOWN AND RETURI		IDUKU AREA, MAKHASA TRIBAL, PROCEED AND PASS ISIBHIAYI ME ROUTE.

-	1		
		transport	GAZETTE
Q'Z		Department:	LGKZNG47-2023-FEB
		Transport	
	SAIN .	Province of KwaZulu-Natal	REGION: ALL
12.15	2207TM2207TM0	00146463 - NOMPONDO TO HLUHLUWE TAXI R	ANK.
			N ONTO R22 ROAD PROCEED AND PASS MAZINYWENI, KWABHEJANE, MGANWINI, GE AND CROSS N2 ROAD MKONGE FARM TO HLUHLUWE AND RETURN TO THE SAME
12.16	2207TM2207XJ1	0051955 - HLUHLUWE TO EMPANGENI	
	MBONAMBI ARE		IGE FARM, TURN LEFT ONTO N2 ROAD PROCEED TO MTUBA, KWAMSANE, MFOLOZI, PROCEED ONTO D342 ROAD, RICHARDSBAY, TURN RIGHT ONTO N2 ROAD, PASS NSEZI NL AND BACK.
12.17	2207TM2207XJ1	0146450 - HLUHLUWE TO EMPANGENI.	
	MBONAMBI ARE		IGE FARM, TURN LEFT ONTO N2 ROAD PROCEED TO MTUBA, KWAMSANE, MFOLOZI, PROCEED ONTO D342 ROAD, RICHARDSBAY, TURN RIGHT ONTO N2 ROAD, PASS NSEZI NL AND BACK.
12.18	KZNNRCBC601N	NS114874 - HLUHLUWE TO MAKHOWE	
	RIGHT INTO P47 ZINTAMBENE SO	70 PAS ECHIBINI CHURCH, PASS HLUHLUWE F	ASS MKHONGO FARM CROSS N2 PASS THREE LODGE, PASS MZINENE RIVER, TURN RIMARY SCHOOL PICK AND DROP, TURN RIGHT INTO D1917 GO STRAIGHT PASS DU JOINT P470 AGAIN TURN LEFT INTO MAKHOWE PICK AND DROP AND RETURN USING
12.19	KZNNRCBC601N	NS114905 - HLUHLUWE TO NIBELA	
	RIGHT AND PRC	DCEED WITH R22, PASS RAILWAY LINE, PASS	ND TURN LEFT INTO R22 TURN LEFT ON THE CIRCLE PASS BUILD IT SHOP THEN TURN UMZINENE RIVER GO STRAIGHT PICK AND DROP PASS KASI FARM, PASS BHICAYI RIVER, AND DROP AND RETURN USING THE SAME ROUTE.
12.20	KZNNRCBC601N	NS114936 - HLUHLUWE TO GABADELA	
	TURN RIGHT ON SCHOOL, PASS	N TOP 470 ROAD PICK UP AND DROP PASSEN	ND TURN RIGHT INTO R22 PASS MKONGE FARM CROSS N2 ROAD, TREE LODGE AND GERS PASS ECHIBINI CHURCH PROCEED PASS UMZINENE RIVER, HLUHLUWE PRIMARY < AND DROP PROCEED TO GABADELA PRIMARY SCHOOL AND RETURN TO THE SAME
12.21	KZNNRCBC601N	NS114967 - HLUHLUWE TO KWAMTHOLE	
	INTO PASS MAC P451 ROAD PICH	ABUZELA RIVER, EZIFUNDENI SCHOOL PICK	NGHT INTO R22 PASS MKONGE FARM, CROSS N2ROAD PASS TREE LODGE, TURN LEFT AND DROP PASSENGERS, PROCEED TO NGODINI, EZIBAYENI TRIBAL TURN LEFT INTO STORE, PASS OPHINDISWENI AREA, MANSIYA SCHOOL TO EMPANZAKAZI AREA PICK
12.22	KZNNRCBC601N	NS114998 - HLUHLUWE TO EMPANZAKAZI	
	RIGHT INTO P74 TRIBAL TURN LE	15 ROAD PASS MACABUXELA RIVER, EZIFUND	NIGHT INTO R22 ROAD PASS MKONGE FARM, CROSS N2 ROAD, PASS TREE LODGE, TURN IENI SCHOOL, PICK UP AND DROP PASSENGERS, PROCEED TO NGODINI, EZIBAYENI ISENGERS PASS KWALANGA STORE, PASS OPHINDISWENI AREA, MANSIYA SCHOOL TO FURN USING THE SAME ROUTE.
12.23	KZNNRCBC601N	NS115029 - HLUHLUWE TO KWAJOBE	
	ROAD, KWAKAA PICK AND DROF	S FARM ISIBHAYI RIVER, PASS MDUKU TRIBA	EFT INTO R22 ROAD PASS RAILWAY STATION TURN RIGHT ON TO R22 PASS FALSE BAY L, MNQOBOKAZI TRIBAL, CROSS LOWER MKHUZE RIVER, TURN LEFT ON TO DG20 ROAD WANE AREA TO KWAJOBE AREA PICK UP AND DROP PASSENGERS AND RETURN WITH
12.24	KZNNRCBC601N	NS115060 - HLUHLUWE TO NKUNDUSI	
	AZULU LODGE ( MAKE A U-TURN	CROSS HLUHLUWE RIVER PROCEED TO EQAN N ON TO P495 ROAD, TURN LEFT ONTO N2 RO	EFT INTO R22 ROAD AND TURN RIGHT ONTO P27 PASS BONAMANZI LODGE, PASS DUM (WINI SCHOOL ONTO D1922 ROAD PICK AND DROP PASSENGERS TO NKUNDUSI AND AD, TURN LEFT INTO D1 23 ROAD PASS KWAMSHENGU FARM PICK AND DROP IVER USING THE SAME ROUTE TO HLUHLUWE TAXI RANK.

		<b>transport</b> Department: Transport Province of KwaZulu-Natal		GAZETTE LGKZNG47-2023-FEB REGION: ALL
1)	Application Nun	<b>1ber:</b> APP0151163	2)	Gazette Number: LGKZNG47-2023-FEB
3)	Applicant: TF M. ID NO. 84041207 Association: KL		4)	Applicant Address: 6 REICHER STREET LADYSMITH 3370
5)	Existing Licence ID NO. NOT APP	Beholder: NOT APPLICABLE LICABLE	6)	Existing Licence Holder Address: NOT APPLICABLE
7)	Type of applicat	ion: NEW OPERATING LICENCE	8)	Operating Licence Number: NOTAVAILABLE
9)	Vehicle Type: M		10)	1 X 15 (SEATED) + 0 (STANDING)
11)	Region: UTHUK	ELA		
12.1	2202DH2100BF0	0051129 - UMBULWANE TO LADYSMITH / LYELL STR	EET TAXI RANK	
				TURN RIGHT INTO MADIBA ROAD INTO CEMETRY ROAD, TURN RN LEFT INTO CRAWSHAW ROAD AND TURN INTO LYLL STREET
	ALTERNATIVELY RANK.	7, FROM ALFRED STREET TURN LEFT INTO MURCHI	SON STREET, TU	IRN LEFT INTO KING STREET TURN INTO LYELL STREET TAXI
		TAXI RANK COMMUNITY HALL, TURN LEFT INTO TS EA IN PIETERS, TURN LEFT INTO BLUE STREET, TUI		URN LEFT INTO PIETERS, TURN LEFT INTO WESTERN GATE IETERS TAXI RANK.
		Y, FROM PIETERS ROAD TURN LEFT INTO P333 ROA TURN LEFT INTO PIERTERS TAXI RANK.	.D, TURN RIGHT I	NTO PIETERS INDISTRIAL AREAS IN PIETERS, TURN LEFT INTO

1		transport		C A ZETTE
2		transport Department:		GAZETTE
		Transport		LGKZNG47-2023-FEB
	AND AND AND AND AND AND AND AND AND AND	Province of KwaZulu-Natal		REGION: ALL
1)	Application Nur	nber: APP0151164	2)	Gazette Number: LGKZNG47-2023-FEB
3)	Applicant: FA H ID NO. 82072053 Association: KL		4)	Applicant Address: P.O BOX 3710 LADYSMITH 3370
5)	Existing Licence ID NO. NOT APP	e Holder: NOT APPLICABLE PLICABLE	6)	Existing Licence Holder Address: NOT APPLICABLE
7)	Type of applicat	ion: NEW OPERATING LICENCE	8)	Operating Licence Number: NOTAVAILABLE
9)	Vehicle Type: M	INIBUS	10)	1 X 15 (SEATED) + 0 (STANDING)
11)	Region: UTHUK	ELA		
12.1	FROM LYELL ST PROCEED ALON STREET, ALONC INTO HIGH STRI R74, TURN RIGH STREET TAXI R/	IG R616, TURN LEFT INTO R74, TURN LEFT INTO KINGSWA' 3 WEST STREET, TURN LEFT INTO APPROVED TAXI RANK I EET, TURN RIGHT INTO SHAWATT STREET, TURN RIGHT IN IT INTO R616, PROCEED ALONG R616, TURN LEFT INTO R1 ANK	Y STREET N BERGV TO SOUT	STREET, TURN LEFT INTO N11, ALONG N11, TURN RIGHT INTO R616, T, TURN RIGHT INTO SOUTH STREET, TURN LEFT INTO WEST VILLE OUTBOUND: FROM APPROVED TAXI RANK IN BERGVILLE, I'H STREET, TURN LEFT INTO KINGSWAY STREET, TURN RIGHT INTO I LEFT INTO N11, INTO LYELL STREET, TURN RIGHT INTO LYELL
12.2		0051118 - LADYSMITH TO NEWCASTLE.		
	ROAD TURN INT		WCASTLE	ELL STREET, TURN LEFT INTO CRAWSHAW ROAD, CRAWSHAW E ROAD N11 AND TURN LEFT INTO ATTEN STREET AND TURN INTO
	OUTBOUND.		OTTILL.	
	FROM NEWCAS		RIGHT INT	AND STREET, TURN RIGHT INTO ATTEN STREET, TURN RIGHT INTO TO THOMPSON ROAD ALONG THOMPSON ROAD INTO ILLING ROAD 4AW ROAD INTO LYELL STREET TAXI RANK.
12.3		0051117 - LADYSMITH TO GREYTOWN.		
	INBOUND.			
				ELL STREET, TURN LEFT INTO N11 AND PROCEED ALONG N11 AND ELL STREET, TURN INTO UMHLANGEINI TAXI RANK IN GREYTOWN.
	OUTBOUND.			
				MUDEN ROAD AND PROCEED ALONG MUDEN ROAD AND TURN 1 AND PROCEED ALONG N11, TURN INTO LYELL STREET TAXI
12.4	2100BF2202DH0	0051113 - LADYSMITH TO HARRISMITH.		
	INBOUND.			
	FROM LYELL ST LYELL STREET	TAXI RANK, TURN LEFT INTO QUEEN STREET, TURN LEFT I	NTO LYE	TO KEATES STREET, TURN RIGHT INTO PORT ROAD, OR FROM ILL STREET, TURN RIGHT INTO KING STREET, ALONG KING STREET, ROAD R103 INTO HARRISMITH ROAD R103, INTO HARRISMITH TAXI
	OUTBOUND.			
		IITH TAXI RANK IN MARCHECHNIA STREET CORNER, GARV AD R103, INTO PORT ROAD, INTO KING STREET, ALONG K		REET, INTO HARRISMITH STREET ROAD R103, PROCEED ALONG EET, TURN RIGHT INTO LYELL STREET RANK.
12.5	2100BF2202EN1 INBOUND.	0051111 - LYELL STREET TO ESTCOURT		
	FROM LYELL ST HARDING STRE	REET TAXI RANK, TURN LEFT INTO QUEEN STREET, TURN ET, TURN LEFT INTO ESTCOURT TAXI RANK.	LEFT INT	TO LYELL STREET, TURN LEFT INTO R103, PROCEED R103 INTO
	LEFT INTO N11,	INTO LYELL STREET, ALONG LYELL STREET, AND TURN R		NTO HARDING STREET, INTO R103, PROCEED ALONG R103, TURN O LYELL STREET TAXI RANK.
12.6	FROM LYELL ST	TO R616 PROCEED ALONG R616 TURN LEFT INTO WINTER		O LYELL STREET, TURN LEFT INTO N11 AND PROCEED ALONG N11, D R616 PROCEED AND TURN LEFT INTO R74 AND TURN RIGHT
		ON TAXI RANK TURN LEFT INTO R74, TURN RIGHT INTO R6 D N11 AND PROCEED ALONG N11 AND TURN INTO LYELL S		EED ALONG R600 TURN RIGHT INTO R616 TURN LEFT INTO R103 NTIL THE TAXI RANK.

		transport	GAZETTE
22		Department:	
		Transport	REGION: ALL
	MARINE AND	Province of KwaZulu-Natal	REGION. ALL
12.7	2100BF2207BP10	0051119 - LADYSMITH TO DUNDEE.	
	INBOUND.		
	ROAD N11 PROC AND TURN RIGH	CEED ALONG NEWCASTLE ROAD N11 ANI	I STREET, TURN INTO LYELL STREET, TURN INTO CRAWSHAW ROAD INTO NEWCASTLE TURN RIGHT INTO R602 ROAD ELANDSLAAGTE ALONG R602 ROAD TURN RIGHT INTO R614 N LEFT INTO VICTORIA STREET, TURN LEFT INTO SMITH STREET AND PROCEED ALONG
	OUTBOUND.		
	R68 TURN RIGH	T INTO KARILANDMAN STREET R68 TURN DAD N11 AND PROCEED ALONG NEWCAS ND DROP OFF AND TURN RIGHT INTO ALF	EET, TURN INTO SMITH STREET, AND RIGHT INTO VICTORIA STREET R68. VICTORIA STREET LEFT INTO R614 AND PROCEED ALONG R614 TURN LEFT INTO R602. TURN LEFT INTO "LE ROAD N11 TURN LEFT INTO THOMPSON ROAD. FROM THOMPSON ROAD TURN INTO RED STREET PROCEED ALONG ALFRED STREET AND TURN LEFT INTO CRAWSHAW ROAD
12.8	INBOUND FROM INTO HARRISMI ALONG MAMLOO APPROVED TAX ROAD, PROCEE	TH R103, ALONG HARRISMITH R103 ROAD DT STREET INTO PHUTHADITSHABA COR I RANK IN PHUTHADITSHABA, CORNER M D ALONG R527 ROAD, INTO MARCKECHN	NTO QUEEN STREET, TURN LEFT INTO DEATE STREET, INTO HARRISMITH ROAD, TURN LEFT , INTO R527 PROCEED R527, TURN LEFT INTO MOMLOOT STREET QWAQWA, PROCEED VER MAMDOI STREET AND MOTEBANG STREET TAXI RANK IN QWAQWA OUTBOUND FROM AMDOI STREET AND MOTEGANG STREET, INTO MAMPOI STREET, TURN RIGHT INTO R527 A STREET, INTO HARRISMITH ROAD R103, PROCEED ALONG HARRISMITH R103, INTO PORT ET, TURN RIGHT INTO LYELL STREET TAXI RANK
12.9	INBOUND: FROM LYELL ST R103 TURN LEF ALONG CROMP AND PROCEED OUTBOUND: FROM OSBORNI	T INTO N3 AND PROCEED ALONG AND TU TON ROAD BACK INTO N3 PROCEED ALO AND TURN LEFT INTO OSBORNE STREET E STREET TAXI RANK TURN LEFT INTO FI	I STREET, TURN INTO LYELL STREET, TURN INTO N11 AND INTO R103 AND PROCEED ALONG RN LEFT INTO PINETOWN OLD MAIN ROAD, TURN INTO CROMPTON ROAD AND DROP OFF IG N3 INTO OLD DUTCH ROAD TURN INTO ALICE STREET TURN LEFT INTO UMNGENI ROAD TAXI RANK. RST AVENUE AND JOIN EPSOME ROAD INTO UMNGENI ROAD AND TURN RIGHT INTO D TURN RIGHT INTO N11 TURN INTO LYELL STREET TAXI RANK.
12.10	FROM LYELL ST INTO R103, PRO TURN LEFT INTO RIGHT INTO CHU OUTBOUND: FROM PINE STR LEFT INTO BOSH	ICEED ALONG R103, TURN LEFT INTO N3, D BOOM STREET, LEFT INTO RETIEF STRI URCH STREET, TURN RIGHT INTO OTTO L REET TAXI RANK, TURN LEFT INTO CHURC HOFF STREET, INTO THE CIRCLE, PROCE	BURG N STREET, TURN LEFT INTO LYELL STREET, ALONG LYELL STREET, TURN LEFT INTO N11, PROCEED ALONG N3, TURN RIGHT INTO CHURCH STREET, TURN RIGHT INTO EAST STREET, ET, TURN RIGHT INTO PIETERMARITZ STREET, TURN LEFT INTO BOSHOFF STREET, TURN ANE, TURN LEFT INTO PIETERMARITZ STREET, TURN LEFT INTO PINE STREET TAXI RANK H STREET, TURN LEFT INTO WEST STREET, TURN RIGHT INTO VICTORIA STREET, TURN ED ALONG, TURN LEFT INTO N3 FREEWAY, PROCEED ALONG N3 FREEWAY, TURN LEFT INTO YELL STREET, ALONG LYELL STREET, TURN RIGHT INTO LYELL STREET TAXI RANK
12.11	2202DH2202DH0	00051110 - LADYSMITH TO WEENEN.	
	INBOUND.		
	ALONG N11, INT	REET TAXI RANK, TURN LEFT INTO QUEE O R103, PROCEED ALONG R103, TURN LE RF STREET, TURN LEFT INTO VALLEY ST	N STREET, TURN LEFT INTO LYELL STREET, ALONG LYELL STREET, TURN LEFT INTO N11, FT INTO R74, PROCEED ALONG R74, TURN LEFT INTO ANDRIES PRETORIUS STREET, TURN REET TAXI RANK IN WEENEN.
	OUTBOUND.		
		EED AND TURN RIGHT INTO R103, PROC	T INTO BOSHOFF STREET, TURN LEFT INTO ANDRIES PRETORIOUS STREET, TURN RIGHT ED INTO R103, TURN LEFT INTO N11, INTO LYELL STREET, TURN EIGHT INTO LYELL STREET
12.12	2202DH2202EN1	0051257 - LADYSMITH TO ESTCOURT.	
	INBOUND.		
		REET TAXI RANK, TURN LEFT INTO QUEE ET, TURN LEFT INTO ESTCOURT TAXI RAI	N STREET, TURN LEFT INTO LYELL STREET, TURN LEFT INTO R103, PROCEED R103 INTO JK.
	OUTBOUND.		
			RA STREET, TURN LEFT INTO HARDING STREET, INTO R103, PROCEED ALONG R103, TURN ET, AND TURN RIGHT INTO LYELL STREET.

		<b>transport</b> Department: Transport Province of KwaZulu-Natal		GAZETTE LGKZNG47-2023-FEB REGION: ALL
1)	Application Num	ber: APP0151165	2)	Gazette Number: LGKZNG47-2023-FEB
3)	Applicant: NJ NO ID NO. 59082303 Association: KLI		4)	Applicant Address: A773 INGONYAMA STREET EZAKHENI 3381
5)	Existing Licence ID NO. NOT APP	Holder: NOT APPLICABLE LICABLE	6)	Existing Licence Holder Address: NOT APPLICABLE
7)	Type of applicati	on: NEW OPERATING LICENCE	8)	Operating Licence Number: NOTAVAILABLE
9)	Vehicle Type: M		10)	1 X 15 (SEATED) + 0 (STANDING)
11)	Region: UTHUKE	ELA		
12.1	2202DH2100BF00051129 - UMBULWANE TO LADYSMITH / LYELL STREET TAXI RANK INBOUND FROM TSAKANE TAXI RANK COMMUNITY HALL, TURN RIGHT INTO TSAKANE ROAD TURN RIGHT INTO MADIBA ROAD INTO CEMETRY ROAD, TURN LEFT INTO ILLING ROAD, OFFLOAD AND LOAD AND TURN INTO ALFRED STREET, TURN LEFT INTO CRAWSHAW ROAD AND TURN INTO LYLL STREET TAXI RANK. ALTERNATIVELY, FROM ALFRED STREET TURN LEFT INTO MURCHISON STREET, TURN LEFT INTO KING STREET TURN INTO LYELL STREET TAXI RANK. OUTBOUND FROM TSAKANE TAXI RANK COMMUNITY HALL, TURN LEFT INTO TSAKANE ROAD, TURN LEFT INTO PIETERS, TURN LEFT INTO WESTERN GATE INDUSTRIAL AREA IN PIETERS, TURN LEFT INTO BLUE STREET, TURN RIGHT INTO PIETERS TAXI RANK. ALTERNATIVELY, FROM PIETERS ROAD TURN LEFT INTO P333 ROAD, TURN RIGHT INTO PIETERS INDISTRIAL AREAS IN PIETERS, TURN LEFT INTO BLUE STREET, TURN LEFT INTO P333 ROAD, TURN RIGHT INTO PIETERS INDISTRIAL AREAS IN PIETERS, TURN LEFT INTO BLUE STREET. TURN LEFT INTO PIETERS TAXI RANK.			

		<b>transport</b> Department: Transport Province of KwaZulu-Natal		GAZETTE LGKZNG47-2023-FEB REGION: ALL
1)	Application Nur	nber: APP0151167	2)	Gazette Number: LGKZNG47-2023-FEB
3)	Applicant: GE M ID NO. 7301105 Association: KL		4)	Applicant Address: PO BOX 4699 EZAKHENI KWAZULU- NATAL
				3381
5)	Existing Licence ID NO. NOT APP	e Holder: NOT APPLICABLE PLICABLE	6)	Existing Licence Holder Address: NOT APPLICABLE
7)	Type of applicat	tion: NEW OPERATING LICENCE	8)	Operating Licence Number: NOTAVAILABLE
9)	Vehicle Type: M	IINIBUS	10)	1 X 15 (SEATED) + 0 (STANDING)
11)	Region: UTHUK	ELA		
12.1	INBOUND. FROM APPROVI P333 ROAD, TUH ROAD, TURN LE STREET, TURN I STREET TURN L TURN RIGHT IN OUTBOUND. FROM ILLING R TURN LEFT INT	RN RIGHT INTO PIETERS ROAD, TURN LEFT TO HI IFT INTO NEWCASTLE ROAD AND TURN LEFT INTO LEFT INTO CRAWSHAW ROAD INTO LYELL STREE LEFT INTO MURCHISON STREET OFF LOAD ALONG TO LYELL STREET TAXI RANK.	IEF LUTHULI STREI ELPMEKAAR ROAD D THOMPSON ROA T TURN LEFT INTC MURCHISON AND ET, TURN RIGHT IN	ET TURN RIGHT INTO MOSES MABIDA STREET, TURN LEFT INTO , DANSKRAAL LOAD AND OFFLOAD, PROCEED TO HELPMEKAAR D, ILLING ROAD LOAD AND OFF LOAD, TURN RIGHT INTO ALFRED LYELL STREET, ALTERNATIVELY, PROCEED ALONG ALFRED D TURN LEFT INTO KING STEED AND LEFT INTO LYELL STREET AND NTO NEWCASTLE ROAD N11, TURN LEFT INTO DRIEFONTEIN ROAD, HT INTO ESIDAKENI BURFORD TAXI RANK.
12.2	INBOUND. FROM SECTION MADIBA, TURN I OR FROM SECTION	RIGHT INTO RHOLIHLANHLA ROAD, ALONG RHOL	I LEFT INTO MOSES HLANHLA INTO PIE ET, TURN RIGHT IN	ITO MOSES MADIBA STREET, ALONG MOSES MADIBA STREET,

	transport       Department:       Transport       Province of KwaZulu-Natal		GAZETTE LGKZNG47-2023-FEB REGION: ALL
1)	Application Number: APP0151170	2)	Gazette Number: LGKZNG47-2023-FEB
3)	Applicant: PV MTAMBO ID NO. 6906210390086 Association: BERGVILLE TAXI ASSOCIATION	4)	Applicant Address: P.O BOX 397 BERGVILLE 3350
5)	Existing Licence Holder: NOT APPLICABLE ID NO. NOT APPLICABLE	6)	Existing Licence Holder Address: NOT APPLICABLE
7)	Type of application: NEW OPERATING LICENCE	8)	Operating Licence Number: NOTAVAILABLE
9) 11)	Vehicle Type: MINIBUS Region: UTHUKELA	10)	1 X 15 (SEATED) + 0 (STANDING)
12.1	2202DH2202DH00047598 - MAZIZINI- BERGVILLE FROM MAZIZINI TAXI RANK STRAIGHT WITH P304, TURN RIGHT INTO SCHOOL, ON THE SAME ROUTE, TURN RIGHT TO P340, TURN LEFT TO BERGVILLE TAXI RANK, DIRECT AND RETURN WITH THE SAME F	TO KINGSWAY, 1	

		<b>transport</b> Department: Transport Province of KwaZulu-Natal		GAZETTE LGKZNG47-2023-FEB REGION: ALL	
1)	Application Nun	nber: APP0151172	2)	Gazette Number: LGKZNG47-2023-FEB	
3)	Applicant: SH G ID NO. 81041151	AMEDE	4)	Applicant Address: P.O BOX 2372 LADYSMITH 3370	
5)	Existing Licence ID NO. NOT APP	e Holder: NOT APPLICABLE PLICABLE	6)	Existing Licence Holder Address: NOT APPLICABLE	
7)		ion: NEW OPERATING LICENCE	8)	Operating Licence Number: NOTAVAILABLE	
9)	Vehicle Type: M		10)	1 X 15 (SEATED) + 0 (STANDING)	
11)	Region: UTHUK				
12.1	2100BF2100191051115 - LADYSMITH TO BERGVILLE INBOUND: FROM LYELL STREET TAXI RANK, TURN LEFT INTO LYELL STREET, ALONG LYELL STREET, TURN LEFT INTO N11, ALONG N11, TURN RIGHT INTO R616, PROCEED ALONG R616, TURN LEFT INTO R74, TURN LEFT INTO KINGSWAY STREET, TURN RIGHT INTO SOUTH STREET, TURN LEFT INTO WEST STREET, ALONG WEST STREET, TURN LEFT INTO APPROVED TAXI RANK IN BERGVILLE OUTBOUND: FROM APPROVED TAXI RANK IN BERGVILLE, INTO HIGH STREET, TURN RIGHT INTO SHAWATT STREET, TURN RIGHT INTO SOUTH STREET, TURN LEFT INTO KINGSWAY STREET, TURN RIGHT INTO R74, TURN RIGHT INTO R616, PROCEED ALONG R616, TURN LEFT INTO R103, TURN LEFT INTO N11, INTO LYELL STREET, TURN RIGHT INTO LYELL STREET TAXI RANK				
12.2	2100BF2100F510	0051118 - LADYSMITH TO NEWCASTLE.			
	INBOUND.				
	ROAD TURN INT		IG NEWCASTLE	L STREET, TURN LEFT INTO CRAWSHAW ROAD, CRAWSHAW ROAD N11 AND TURN LEFT INTO ATTEN STREET AND TURN INTO	
	OUTBOUND.				
	NEWCASTLE RC		URN RIGHT INT	ND STREET, TURN RIGHT INTO ATTEN STREET, TURN RIGHT INTO O THOMPSON ROAD ALONG THOMPSON ROAD INTO ILLING ROAD AW ROAD INTO LYELL STREET TAXI RANK.	
12.3	2100BF2202C710	0051117 - LADYSMITH TO GREYTOWN.			
	INBOUND.				
				L STREET, TURN LEFT INTO N11 AND PROCEED ALONG N11 AND LL STREET, TURN INTO UMHLANGEINI TAXI RANK IN GREYTOWN.	
	OUTBOUND.				
				AUDEN ROAD AND PROCEED ALONG MUDEN ROAD AND TURN AND PROCEED ALONG N11, TURN INTO LYELL STREET TAXI	
12.4	2100BF2202DH0	0051113 - LADYSMITH TO HARRISMITH.			
	INBOUND.				
	FROM LYELL ST LYELL STREET T INTO PORT ROA	TAXI RANK, TURN LEFT INTO QUEEN STREET, TURN L	EFT INTO LYEL	D KEATES STREET, TURN RIGHT INTO PORT ROAD, OR FROM L STREET, TURN RIGHT INTO KING STREET, ALONG KING STREET, DAD R103 INTO HARRISMITH ROAD R103, INTO HARRISMITH TAXI	
	OUTBOUND.				
	FROM HARRISM HARRISMITH RC	ITH TAXI RANK IN MARCHECHNIA STREET CORNER, ( AD R103, INTO PORT ROAD, INTO KING STREET, ALO	GARVODE STRE	ET, INTO HARRISMITH STREET ROAD R103, PROCEED ALONG ET, TURN RIGHT INTO LYELL STREET RANK.	
12.5	INBOUND. FROM LYELL ST	0051111 - LYELL STREET TO ESTCOURT REET TAXI RANK, TURN LEFT INTO QUEEN STREET, 1 ET, TURN LEFT INTO ESTCOURT TAXI RANK.	TURN LEFT INT(	D LYELL STREET, TURN LEFT INTO R103, PROCEED R103 INTO	
	LEFT INTO N11,	INTO LYELL STREET, ALONG LYELL STREET, AND TU	, TURN LEFT IN RN RIGHT INTO	TO HARDING STREET, INTO R103, PROCEED ALONG R103, TURN LYELL STREET TAXI RANK.	
12.6	FROM LYELL ST TURN RIGHT INT INTO WINTERTC	TO R616 PROCEED ALONG R616 TURN LEFT INTO WIN	URN LEFT INTO	LYELL STREET, TURN LEFT INTO N11 AND PROCEED ALONG N11, R616 PROCEED AND TURN LEFT INTO R74 AND TURN RIGHT	
		ON TAXI RANK TURN LEFT INTO R74, TURN RIGHT IN ) N11 AND PROCEED ALONG N11 AND TURN INTO LYI		ED ALONG R600 TURN RIGHT INTO R616 TURN LEFT INTO R103 TIL THE TAXI RANK.	

		transport	GAZETTE
4		Department:	LGKZNG47-2023-FEB
		Transport	REGION: ALL
	AND SAUE	Province of KwaZulu-Natal	healon. All
12.7	2100BF2207BP1	0051119 - LADYSMITH TO DUNDEE.	
	INBOUND.		
	ROAD N11 PRO AND TURN RIGH	CEED ALONG NEWCASTLE ROAD N11 AND TUP	REET, TURN INTO LYELL STREET, TURN INTO CRAWSHAW ROAD INTO NEWCASTLE IN RIGHT INTO R602 ROAD ELANDSLAAGTE ALONG R602 ROAD TURN RIGHT INTO R614 IT INTO VICTORIA STREET, TURN LEFT INTO SMITH STREET AND PROCEED ALONG
	OUTBOUND.		
	R68 TURN RIGH	T INTO KARILANDMAN STREET R68 TURN LEF DAD N11 AND PROCEED ALONG NEWCASTLE F ND DROP OFF AND TURN RIGHT INTO ALFRED	TURN INTO SMITH STREET, AND RIGHT INTO VICTORIA STREET R68. VICTORIA STREET I INTO R614 AND PROCEED ALONG R614 TURN LEFT INTO R602. TURN LEFT INTO OAD N11 TURN LEFT INTO THOMPSON ROAD. FROM THOMPSON ROAD TURN INTO STREET PROCEED ALONG ALFRED STREET AND TURN LEFT INTO CRAWSHAW ROAD
12.8	INBOUND FROM INTO HARRISMI ALONG MAMLO APPROVED TAX ROAD, PROCEE	TH R103, ALONG HARRISMITH R103 ROAD, INT OT STREET INTO PHUTHADITSHABA CORNER I (I RANK IN PHUTHADITSHABA, CORNER MAMD	QUEEN STREET, TURN LEFT INTO DEATE STREET, INTO HARRISMITH ROAD, TURN LEFT O R527 PROCEED R527, TURN LEFT INTO MOMLOOT STREET QWAQWA, PROCEED WAMDOI STREET AND MOTEBANG STREET TAXI RANK IN QWAQWA OUTBOUND FROM OI STREET AND MOTEGANG STREET, INTO MAMPOI STREET, TURN RIGHT INTO R527 REET, INTO HARRISMITH ROAD R103, PROCEED ALONG HARRISMITH R103, INTO PORT URN RIGHT INTO LYELL STREET TAXI RANK
12.9	INBOUND: FROM LYELL ST R103 TURN LEF ALONG CROMP AND PROCEED OUTBOUND: FROM OSBORN	T INTO N3 AND PROCEED ALONG AND TURN L TON ROAD BACK INTO N3 PROCEED ALONG N3 AND TURN LEFT INTO OSBORNE STREET TAXI E STREET TAXI RANK TURN LEFT INTO FIRST /	REET, TURN INTO LYELL STREET, TURN INTO N11 AND INTO R103 AND PROCEED ALONG EFT INTO PINETOWN OLD MAIN ROAD, TURN INTO CROMPTON ROAD AND DROP OFF 3 INTO OLD DUTCH ROAD TURN INTO ALICE STREET TURN LEFT INTO UMNGENI ROAD RANK. WENUE AND JOIN EPSOME ROAD INTO UMNGENI ROAD AND TURN RIGHT INTO RN RIGHT INTO N11 TURN INTO LYELL STREET TAXI RANK.
12.10	FROM LYELL ST INTO R103, PRO TURN LEFT INTO RIGHT INTO CH OUTBOUND: FROM PINE STF	ICEED ALONG R103, TURN LEFT INTO N3, PROU D BOOM STREET, LEFT INTO RETIEF STREET, URCH STREET, TURN RIGHT INTO OTTO LANE, REET TAXI RANK, TURN LEFT INTO CHURCH ST	REET, TURN LEFT INTO LYELL STREET, ALONG LYELL STREET, TURN LEFT INTO N11, CEED ALONG N3, TURN RIGHT INTO CHURCH STREET, TURN RIGHT INTO EAST STREET, FURN RIGHT INTO PIETERMARITZ STREET, TURN LEFT INTO BOSHOFF STREET, TURN TURN LEFT INTO PIETERMARITZ STREET, TURN LEFT INTO PINE STREET TAXI RANK REET, TURN LEFT INTO WEST STREET, TURN RIGHT INTO VICTORIA STREET, TURN ONG, TURN LEFT INTO N3 FREEWAY, PROCEED ALONG N3 FREEWAY, TURN LEFT INTO
			STREET, ALONG LYELL STREET, TURN RIGHT INTO LYELL STREET TAXI RANK
12.11	2202DH2202DH0 INBOUND.	00051110 - LADYSMITH TO WEENEN.	
	ALONG N11, INT		REET, TURN LEFT INTO LYELL STREET, ALONG LYELL STREET, TURN LEFT INTO N11, ITO R74, PROCEED ALONG R74, TURN LEFT INTO ANDRIES PRETORIUS STREET, TURN TAXI RANK IN WEENEN.
	OUTBOUND.		
		CEED AND TURN RIGHT INTO R103, PROCEED I	TO BOSHOFF STREET, TURN LEFT INTO ANDRIES PRETORIOUS STREET, TURN RIGHT NTO R103, TURN LEFT INTO N11, INTO LYELL STREET, TURN EIGHT INTO LYELL STREET

		transport		GAZETTE
9		Department:		LGKZNG47-2023-FEB
4	AND AND AND A	Transport <b>Province of KwaZulu-Natal</b>		REGION: ALL
1)	Application Nun	nber: APP0151173	2)	Gazette Number: LGKZNG47-2023-FEB
3)	Applicant: AM M ID NO. 63052154 Association: KL		4)	Applicant Address: HOUSE NO:1555 SECTION E LADYSMITH 3370
5)	Existing Licence ID NO. NOT APF	e Holder: NOT APPLICABLE LICABLE	6)	Existing Licence Holder Address: NOT APPLICABLE
7)	Type of applicat	ion: NEW OPERATING LICENCE	8)	Operating Licence Number: NOTAVAILABLE
9)	Vehicle Type: M		10)	1 X 15 (SEATED) + 0 (STANDING)
11)	Region: UTHUK	ELA		
12.1	1 2100BF21001910051115 - LADYSMITH TO BERGVILLE INBOUND: FROM LYELL STREET TAXI RANK, TURN LEFT INTO LYELL STREET, ALONG LYELL STREET, TURN LEFT INTO N11, ALONG N11, TURN RIGHT INTO R616 PROCEED ALONG R616, TURN LEFT INTO R74, TURN LEFT INTO KINGSWAY STREET, TURN RIGHT INTO SOUTH STREET, TURN LEFT INTO WEST STREET, ALONG WEST STREET, TURN LEFT INTO APPROVED TAXI RANK IN BERGVILLE OUTBOUND: FROM APPROVED TAXI RANK IN BERGVILLE, INTO HIGH STREET, TURN RIGHT INTO SHAWATT STREET, TURN RIGHT INTO SOUTH STREET, TURN LEFT INTO KINGSWAY STREET, TURN RIGHT INT R74, TURN RIGHT INTO R616, PROCEED ALONG R616, TURN LEFT INTO R103, TURN LEFT INTO N11, INTO LYELL STREET, TURN RIGHT INTO LYELL STREET TAXI RANK			
12.2	2100BF2100F510	0051118 - LADYSMITH TO NEWCASTLE.		
	INBOUND.			
	FROM LYELL STREET TAXI RANK TURN LEFT INTO QUEEN STREET, TURN INTO LYELL STREET, TURN LEFT INTO CRAWSHAW ROAD, CRAWSHAW ROAD TURN INTO NEWCASTLE ROAD INTO N11 AND PROCEED ALONG NEWCASTLE ROAD N11 AND TURN LEFT INTO ATTEN STREET AND TURN INTO KIRKLAND STREET TURN RIGHT INTO NEWCASTLE RANK INTO TERMINUS STREE.			
	OUTBOUND.			
	NEWCASTLE RC		IRN RIGHT INT	ND STREET, TURN RIGHT INTO ATTEN STREET, TURN RIGHT INTO O THOMPSON ROAD ALONG THOMPSON ROAD INTO ILLING ROAD AW ROAD INTO LYELL STREET TAXI RANK.
12.3	FROM LYELL ST	TO R616 PROCEED ALONG R616 TURN LEFT INTO WIN		D LYELL STREET, TURN LEFT INTO N11 AND PROCEED ALONG N11, R616 PROCEED AND TURN LEFT INTO R74 AND TURN RIGHT
	TURN LEFT INTO	O N11 AND PROCEED ALONG N11 AND TURN INTO LYE		EED ALONG R600 TURN RIGHT INTO R616 TURN LEFT INTO R103 ITIL THE TAXI RANK.
12.4		0051119 - LADYSMITH TO DUNDEE.		
	INBOUND.			
	ROAD N11 PROC AND TURN RIGH	CEED ALONG NEWCASTLE ROAD N11 AND TURN RIGH	T INTO R602 R	LI STREET, TURN INTO CRAWSHAW ROAD INTO NEWCASTLE OAD ELANDSLAAGTE ALONG R602 ROAD TURN RIGHT INTO R614 IEET, TURN LEFT INTO SMITH STREET AND PROCEED ALONG
	OUTBOUND.			
	R68 TURN RIGH	T INTO KARILANDMAN STREET R68 TURN LEFT INTO F DAD N11 AND PROCEED ALONG NEWCASTLE ROAD N1 ID DROP OFF AND TURN RIGHT INTO ALFRED STREET	1 TURN LEFT	REET, AND RIGHT INTO VICTORIA STREET R68. VICTORIA STREET CEED ALONG R614 TURN LEFT INTO R602. TURN LEFT INTO INTO THOMPSON ROAD. FROM THOMPSON ROAD TURN INTO ONG ALFRED STREET AND TURN LEFT INTO CRAWSHAW ROAD
12.5	INBOUND: FROM LYELL ST R103 TURN LEF ALONG CROMP AND PROCEED OUTBOUND:	T INTO N3 AND PROCEED ALONG AND TURN LEFT INTO TON ROAD BACK INTO N3 PROCEED ALONG N3 INTO C AND TURN LEFT INTO OSBORNE STREET TAXI RANK.	D PINETOWN ( DLD DUTCH RC	LL STREET, TURN INTO N11 AND INTO R103 AND PROCEED ALONG DLD MAIN ROAD, TURN INTO CROMPTON ROAD AND DROP OFF JAD TURN INTO ALICE STREET TURN LEFT INTO UMNGENI ROAD
		E STREET TAXI RANK TURN LEFT INTO FIRST AVENUE ET, JOIN N3 AND PROCEED ALONG N3 AND TURN RIGH		SOME ROAD INTO UMNGENI ROAD AND TURN RIGHT INTO URN INTO LYELL STREET TAXI RANK.

		<b>transport</b> Department: Transport Province of KwaZulu-Natal		GAZETTE LGKZNG47-2023-FEB REGION: ALL
1)	Application Nur	nber: APP0151174	2)	Gazette Number: LGKZNG47-2023-FEB
3)	Applicant: SA Z ID NO. 5109020 <sup>-</sup> Association: KL		4)	Applicant Address: PO. BOX 2489 LADYSMITH 3370
5)	Existing Licence ID NO. NOT APP	e Holder: NOT APPLICABLE PLICABLE	6)	Existing Licence Holder Address: NOT APPLICABLE
7)	Type of applicat	tion: NEW OPERATING LICENCE	8)	Operating Licence Number: NOTAVAILABLE
9)	Vehicle Type: M	IINIBUS	10)	1 X 15 (SEATED) + 0 (STANDING)
11)	Region: UTHUK	ELA		
12.1	2202DF2100BF0	0051108 - WATERSMEET TO LADYSMITH / LYELL STR	EET TAXI RANK	
	INBOUND.			
	WATERSMEET F ROAD, ALONG F	ROAD, TO PEACE TOWN, OFF LOAD PASSENGERS AN IARRISMITH ROAD, TURN LEFT INTO PORT ROAD, AL	ND PROCEED W	THINI LOAD, GCABHANE LOAD, GCIZELA LOAD, PROCEED WITH ITH WATERSMEET ROAD, TURN LEFT INTO R103 HARRISMITH AD TURN LEFT INTO KEATE STREET, PROCEED INTO ALEXANDRA 'ELL STREET, TURN LEFT INTO LYELL STREET TAXI RANK.
	OR.			
	FROM HARRISM STREET TAXI R		, TURN LEFT LY	ELL STREET, ALONG LYELL STREET, TURN RIGHT INTO LYELL
	OUTBOUND.			
	STREET, INTO F	PORT ROAD, INTO HARRISMITH ROAD, INTO R103, TU	JRN RIGHT INTO	LL STREET, ALONG LYELL STREET, TURN RIGHT INTO KING WATERSMEET ROAD, PROCEED TO PEACETOWN LOAD, ABHANE OFF LOAD AND LOAD, TO HLATHINI OFFLOAD AND LOAD.
	OR.			
	ROAD INTO HAP WATERSMEET P	RRISMITH ROAD, INTO R103, TURN RIGHT WATERSME	EET ROAD, PRO	STREET, TURN LEFT INTO KEAT STREET, TURN RIGHT INTO PORT CEED TO PEACE TOWN, LOAD PASSENGERS, PROCEED INTO BHANE OFF LOAD AND LOAD PASSENGERS TO HLATHINI OFF

		<b>transport</b> Department: Transport Province of KwaZulu-Natal		GAZETTE LGKZNG47-2023-FEB REGION: ALL
1)	Application Num	ber: APP0151175	2)	Gazette Number: LGKZNG47-2023-FEB
3)	Applicant: SM TI ID NO. 79040957 Association: KLI		4)	Applicant Address: E2945 EZAKHENI 3381
5)	Existing Licence ID NO. NOT APP	Holder: NOT APPLICABLE LICABLE	6)	Existing Licence Holder Address: NOT APPLICABLE
7)	Type of applicati	on: NEW OPERATING LICENCE	8)	Operating Licence Number: NOTAVAILABLE
9)	Vehicle Type: MI	NIBUS	10)	1 X 15 (SEATED) + 0 (STANDING)
11)	Region: UTHUKE	ELA		
12.1	INBOUND. FROM APPROVE P333 ROAD, TUR ROAD, TURN LEF STREET, TURN L STREET TURN LI TURN RIGHT INT OUTBOUND. FROM ILLING RC TURN LEFT INTC	N RIGHT INTO PIETERS ROAD, TURN LEFT TO HELPME FT INTO NEWCASTLE ROAD AND TURN LEFT INTO THO EFT INTO CRAWSHAW ROAD INTO LYELL STREET TUR EFT INTO MURCHISON STREET OFF LOAD ALONG MUR O LYELL STREET TAXI RANK.	EKAAR ROAD MPSON ROAI IN LEFT INTO ICHISON AND JRN RIGHT IN	ET TURN RIGHT INTO MOSES MABIDA STREET, TURN LEFT INTO , DANSKRAAL LOAD AND OFFLOAD, PROCEED TO HELPMEKAAR D, ILLING ROAD LOAD AND OFF LOAD, TURN RIGHT INTO ALFRED I LYELL STREET, ALTERNATIVELY, PROCEED ALONG ALFRED D TURN LEFT INTO KING STEED AND LEFT INTO LYELL STREET AND ITO NEWCASTLE ROAD N11, TURN LEFT INTO DRIEFONTEIN ROAD, HT INTO ESIDAKENI BURFORD TAXI RANK.
12.2	INBOUND. FROM SECTION MADIBA, TURN F OR FROM SECTION	IGHT INTO RHOLİHLANHLA ROAD, ALONG RHOLIHLANI	INTO MOSES HLA INTO PIE JRN RIGHT IN	ITO MOSES MADIBA STREET, ALONG MOSES MADIBA STREET,

		transport		C A ZETTE
25		transport Department:		GAZETTE
		Transport		LGKZNG47-2023-FEB
	Allowing State	Province of KwaZulu-Natal		REGION: ALL
1)	Application Nur	nber: APP0151177	2)	Gazette Number: LGKZNG47-2023-FEB
3)	Applicant: MJ G ID NO. 83030367 Association: KL		4)	Applicant Address: PO BOX 2372 LADYSMITH
	Existing Licono	e Holder: NOT APPLICABLE	0	3370 Existing Licence Holder Address:
5)	ID NO. NOT APP		6)	NOT APPLICABLE
7)			8)	Operating Licence Number: NOTAVAILABLE
9) 11)	Vehicle Type: M Region: UTHUK		10)	1 X 15 (SEATED) + 0 (STANDING)
12.1		0051115 - LADYSMITH TO BERGVILLE INBOUND:		
	FROM LYELL ST PROCEED ALON STREET, ALONG INTO HIGH STRI	REET TAXI RANK, TURN LEFT INTO LYELL STREET, ALONG IG R616, TURN LEFT INTO R74, TURN LEFT INTO KINGSWA' & WEST STREET, TURN LEFT INTO APPROVED TAXI RANK I ZET, TURN RIGHT INTO SHAWATT STREET, TURN RIGHT IN IT INTO R616, PROCEED ALONG R616, TURN LEFT INTO R1	Y STREET N BERGV TO SOUT	STREET, TURN LEFT INTO N11, ALONG N11, TURN RIGHT INTO R616, T, TURN RIGHT INTO SOUTH STREET, TURN LEFT INTO WEST VILLE OUTBOUND: FROM APPROVED TAXI RANK IN BERGVILLE, TH STREET, TURN LEFT INTO KINGSWAY STREET, TURN RIGHT INTO I LEFT INTO N11, INTO LYELL STREET, TURN RIGHT INTO LYELL
12.2		0051118 - LADYSMITH TO NEWCASTLE.		
	INBOUND.			
	ROAD TURN INT		WCASTLE	ELL STREET, TURN LEFT INTO CRAWSHAW ROAD, CRAWSHAW E ROAD N11 AND TURN LEFT INTO ATTEN STREET AND TURN INTO
	OUTBOUND.			
	NEWCASTLE RC		RIGHT IN	AND STREET, TURN RIGHT INTO ATTEN STREET, TURN RIGHT INTO TO THOMPSON ROAD ALONG THOMPSON ROAD INTO ILLING ROAD HAW ROAD INTO LYELL STREET TAXI RANK.
12.3	2100BF2202C71	0051117 - LADYSMITH TO GREYTOWN.		
	INBOUND.			
				ELL STREET, TURN LEFT INTO N11 AND PROCEED ALONG N11 AND ELL STREET, TURN INTO UMHLANGEINI TAXI RANK IN GREYTOWN.
	OUTBOUND.			
				MUDEN ROAD AND PROCEED ALONG MUDEN ROAD AND TURN 1 AND PROCEED ALONG N11, TURN INTO LYELL STREET TAXI
12.4	2100BF2202DH0	0051113 - LADYSMITH TO HARRISMITH.		
	INBOUND.			
	FROM LYELL ST LYELL STREET	TAXI RANK, TURN LEFT INTO QUEEN STREET, TURN LEFT I	NTO LYE	TO KEATES STREET, TURN RIGHT INTO PORT ROAD, OR FROM SLL STREET, TURN RIGHT INTO KING STREET, ALONG KING STREET, ROAD R103 INTO HARRISMITH ROAD R103, INTO HARRISMITH TAXI
	OUTBOUND.			
		ITH TAXI RANK IN MARCHECHNIA STREET CORNER, GARV DAD R103, INTO PORT ROAD, INTO KING STREET, ALONG K		REET, INTO HARRISMITH STREET ROAD R103, PROCEED ALONG EET, TURN RIGHT INTO LYELL STREET RANK.
12.5	2100BF2202EN1 INBOUND.	0051111 - LYELL STREET TO ESTCOURT		
	FROM LYELL ST	REET TAXI RANK, TURN LEFT INTO QUEEN STREET, TURN ET, TURN LEFT INTO ESTCOURT TAXI RANK.	LEFT INT	TO LYELL STREET, TURN LEFT INTO R103, PROCEED R103 INTO
		RT TAXI RANK, TURN LEFT INTO ALEXANDRA STREET, TUR INTO LYELL STREET, ALONG LYELL STREET, AND TURN R		NTO HARDING STREET, INTO R103, PROCEED ALONG R103, TURN O LYELL STREET TAXI RANK.
12.6	FROM LYELL ST	TO R616 PROCEED ALONG R616 TURN LEFT INTO WINTER		O LYELL STREET, TURN LEFT INTO N11 AND PROCEED ALONG N11, D R616 PROCEED AND TURN LEFT INTO R74 AND TURN RIGHT
		ON TAXI RANK TURN LEFT INTO R74, TURN RIGHT INTO R6 D N11 AND PROCEED ALONG N11 AND TURN INTO LYELL S		EED ALONG R600 TURN RIGHT INTO R616 TURN LEFT INTO R103 NTIL THE TAXI RANK.

		transport	GAZETTE
0		Department:	LGKZNG47-2023-FEB
		Transport	
	ANNUAL AND	Province of KwaZulu-Natal	REGION: ALL
12.7	2100BF2207BP1	0051119 - LADYSMITH TO DUNDEE.	
	INBOUND.		
	ROAD N11 PROC AND TURN RIGH	CEED ALONG NEWCASTLE ROAD N11 AND TUR	EET, TURN INTO LYELL STREET, TURN INTO CRAWSHAW ROAD INTO NEWCASTLE N RIGHT INTO R602 ROAD ELANDSLAAGTE ALONG R602 ROAD TURN RIGHT INTO R614 T INTO VICTORIA STREET, TURN LEFT INTO SMITH STREET AND PROCEED ALONG
	OUTBOUND.		
	R68 TURN RIGH	T INTO KARILANDMAN STREET R68 TURN LEFT DAD N11 AND PROCEED ALONG NEWCASTLE R4 ID DROP OFF AND TURN RIGHT INTO ALFRED S	FURN INTO SMITH STREET, AND RIGHT INTO VICTORIA STREET R68. VICTORIA STREET INTO R614 AND PROCEED ALONG R614 TURN LEFT INTO R602. TURN LEFT INTO DAD N11 TURN LEFT INTO THOMPSON ROAD. FROM THOMPSON ROAD TURN INTO STREET PROCEED ALONG ALFRED STREET AND TURN LEFT INTO CRAWSHAW ROAD
12.8	INBOUND FROM INTO HARRISMI ALONG MAMLOO APPROVED TAX ROAD, PROCEE	TH R103, ALONG HARRISMITH R103 ROAD, INTO DT STREET INTO PHUTHADITSHABA CORNER M I RANK IN PHUTHADITSHABA, CORNER MAMDO	QUEEN STREET, TURN LEFT INTO DEATE STREET, INTO HARRISMITH ROAD, TURN LEFT 0 R527 PROCEED R527, TURN LEFT INTO MOMLOOT STREET QWAQWA, PROCEED IAMDOI STREET AND MOTEBANG STREET TAXI RANK IN QWAQWA OUTBOUND FROM 01 STREET AND MOTEGANG STREET, INTO MAMPOI STREET, TURN RIGHT INTO R527 REET, INTO HARRISMITH ROAD R103, PROCEED ALONG HARRISMITH R103, INTO PORT JRN RIGHT INTO LYELL STREET TAXI RANK
12.9	INBOUND: FROM LYELL ST R103 TURN LEF ALONG CROMPT AND PROCEED OUTBOUND: FROM OSBORN	T INTO N3 AND PROCEED ALONG AND TURN LE TON ROAD BACK INTO N3 PROCEED ALONG N3 AND TURN LEFT INTO OSBORNE STREET TAXI E STREET TAXI RANK TURN LEFT INTO FIRST A	EET, TURN INTO LYELL STREET, TURN INTO N11 AND INTO R103 AND PROCEED ALONG FT INTO PINETOWN OLD MAIN ROAD, TURN INTO CROMPTON ROAD AND DROP OFF INTO OLD DUTCH ROAD TURN INTO ALICE STREET TURN LEFT INTO UMNGENI ROAD RANK. VENUE AND JOIN EPSOME ROAD INTO UMNGENI ROAD AND TURN RIGHT INTO RA RIGHT INTO N11 TURN INTO LYELL STREET TAXI RANK.
12.10	FROM LYELL ST INTO R103, PRO TURN LEFT INTO	CEED ALONG R103, TURN LEFT INTO N3, PROC DBOOM STREET, LEFT INTO RETIEF STREET, T	REET, TURN LEFT INTO LYELL STREET, ALONG LYELL STREET, TURN LEFT INTO N11, SED ALONG N3, TURN RIGHT INTO CHURCH STREET, TURN RIGHT INTO EAST STREET, URN RIGHT INTO PIETERMARITZ STREET, TURN LEFT INTO BOSHOFF STREET, TURN TURN LEFT INTO PIETERMARITZ STREET, TURN LEFT INTO PINE STREET TAXI RANK
	LEFT INTO BOSI	HOFF STREET, INTO THE CIRCLE, PROCEED AL	REET, TURN LEFT INTO WEST STREET, TURN RIGHT INTO VICTORIA STREET, TURN ONG, TURN LEFT INTO N3 FREEWAY, PROCEED ALONG N3 FREEWAY, TURN LEFT INTO STREET, ALONG LYELL STREET, TURN RIGHT INTO LYELL STREET TAXI RANK
12.11	2202DH2202DH0	0051110 - LADYSMITH TO WEENEN.	
	INBOUND.		
	ALONG N11, INT		REET, TURN LEFT INTO LYELL STREET, ALONG LYELL STREET, TURN LEFT INTO N11, TO R74, PROCEED ALONG R74, TURN LEFT INTO ANDRIES PRETORIUS STREET, TURN TAXI RANK IN WEENEN.
	OUTBOUND.		
		EED AND TURN RIGHT INTO R103, PROCEED IN	O BOSHOFF STREET, TURN LEFT INTO ANDRIES PRETORIOUS STREET, TURN RIGHT NTO R103, TURN LEFT INTO N11, INTO LYELL STREET, TURN EIGHT INTO LYELL STREET

	transport         Department:         Transport         Province of KwaZulu-Natal		GAZETTE LGKZNG47-2023-FEB REGION: ALL
1)	Application Number: APP0151178	2)	Gazette Number: LGKZNG47-2023-FEB
3)	Applicant: NW ZWANE ID NO. 9909245244085 Association: MHLUMAYO TAXI ASSOCIATION	4)	Applicant Address: P.O BOX 4828 EZAKHENI 3381
5)	Existing Licence Holder: NOT APPLICABLE ID NO. NOT APPLICABLE	6)	Existing Licence Holder Address: NOT APPLICABLE
7)	Type of application: NEW OPERATING LICENCE	8)	Operating Licence Number: LGKZN0303001199
9)	Vehicle Type: MINIBUS	10)	1 X 15 (SEATED) + 0 (STANDING)
11)	Region: UTHUKELA		
12.1	2202DH2202DH00054592 - MHLUMAYO TAXI RANK TO KWA THUSHANE FROM MHLUMAYO TAXI RANK TO KWA THUSHANE, M HLONYANA, STRAIGHT TO WEENEN TAXI RANK (ONLY DROPPING OF P, SCHOOL, LADYSMITH ROAD, TURN LEFT EZINKANTOLO, KWA SHEZI RE NHLALAKAHLE MISSION, BACK TO LADYSMITH ROAD, TURN RIGHT M/ ROAD, TURN LEFT TO HELPMEKAAR ROAD, TURN LEFT TO N11 TO SHE STREET, INTO GROUP, BACK TO HYDE STREET AND FAIRDOUGH STREE CONVENT STREET (DROP OFF), TURN RIGHT TO MURCHISON STREET, QUEEN STREET, TO POORT ROAD, TURN LEFT BATTERY STREET TO H ROUTE.	ASSENGERS SIDENTS, FF AHLABATHIN PSTONE RO EET, TURN LE TURN LEFT	ALLOWED ) KWAMANKANDANE, TO NTOKOZWENI PRIMARY ROM EZINKANTOLO BACK TO LADYSMITH ROAD, TURN RIGHT I RESIDENTS NEAR HADEBE RESIDENTS, BACK TO LADYSMITH AD, TURN LEFT TO FAIRDOUGH STREET TURN RIGHT TO HYDE EFT TO EGERTON DRIVE, TURN RIGHT TO DIAMANA STREET, TO ALEXANDRA STREET, TURN RIGHT TO LYLLE STREET, TO

		transport		CAZETTE	
2		Department:		GAZETTE	
		Transport		LGKZNG47-2023-FEB	
	AND STREET	Province of KwaZulu-Natal		REGION: ALL	
1)	Application Nur	nber: APP0151185	2)	Gazette Number: LGKZNG47-2023-FEB	
3)	Applicant: NP M ID NO. 81042303		4)	Applicant Address: PO BOX 436	
		OUTHU DISTRICT PIONEERS TAXI ASSOC.		NQUTHU 3135	
5)	Existing Licence ID NO. NOT APP	• Holder: NOT APPLICABLE LICABLE	6)	Existing Licence Holder Address: NOT APPLICABLE	
7)	Type of applicat	ion: NEW OPERATING LICENCE	8)	Operating Licence Number: LGKZN0203000390	
9)	Vehicle Type: M	INIBUS	10)	1 X 15 (SEATED) + 0 (STANDING)	
11)	Region: UMZIN	ATHI 0050419 - CONDITIONS/RESTRICTIONS			
12.1	<ol> <li>PASSENGERS MAY BE PICKED UP AND / OR SET DOWN ONLY DESIGNATED TAXI RANKS OR TAXI STOPS, WHICH SHALL EXCLUDE BUS STOPS.</li> <li>ON THE INBOUND TRIP TO DURBAN, PIETERMARITZBURG, EMPANGENI, NEWCASTLE, VRYHEID, DUNDEE, LADYSMITH, AND JOHANNESBURG NO PASSENGERS MAY BE PICKED UP ON ROUTE FROM LEAVING THE MAGISTERIAL OF NQUTHU UNTIL REACHING THE DESTINATION RANK.</li> <li>ON THE RETURN TRIP TO NQUTHU, NO PASSENGERS MAY BE SET DOWN UNTIL REACHING THE MAGISTERIAL DISTRICT OF NQUTHU.</li> <li>ENTRY OR RANKING ON PRIVATE PROPERTY IS NOT PERMITTED WITHOUT THE WRITTENPERMISSION OF THE LANDLORD, A COPY OF WHICH MUST BE SUPPLIED TO THE BOARD BEFORE UPLIFTING THE OPERATING LICENCE</li> <li>WITHOUT HAVING ENTERED INTO AN AGREEMENT WITH THE OTHER OPERATING LICENCE</li> <li>WITHOUT HE RON, PICKING UP OR SETTING DOWN OF PASSENGERS ON SUCH ROUTE IS NOT PERMITTED. A COPY OF SUCH AGREEMENT MUS BE SUPPLIED TO THE BOARD.</li> <li>A TANKSK, WHETHER ON-STREET OR OFF-STREET, ONLY THE TAXIS THAT CAN BE ACCOMMODATED IN THE DEMARCATED AREA MAY OCCUPY THE RANK, EXCESS VEHICLES MUST HOLD ELSEWHERE AT DESIGNATED HOLDING ARREARS.</li> <li>RANK PERMITS OR LETTERS OF AUTHORITY MUST BE PRODUCED WHEN UPLIFTING, IN RESPECT OF ALL RANKS IN MUNICIPAL ARREARS, IN PARTICULAR MAJOR TOWNS AND LITES AND IN PARTICULAR IN RESPECT OF INTER-PROVINCIAL DESTINATIONS.</li> <li>THE VEHICLE MUST BE COVERED BY MOTOR VEHICLE INSURANCE AS WELL AS PERSONAL LIABILITY INSURANCE.</li> <li>THE ALLOCATION OF ANY ROUTE OR PORTION OF HE ROUTE IS SUBJECT TO THE CONDITION THEREOF WILL, OR HAS CAUSED CONFLIC ON FLOCE ON FORTION THE RADIUST AND SUCH ROUTE OR PORTION THEREOF AND ALLOCATED IN GOOD FAITH AND SUCH ROUTE WILL BE INVALID SHOULD TO TRANSPIRE THAT THE ROUTE OR PORTION THEREOF OWILL, OR HAS CAUSED CONFLIC DUE TO THE ADARD.</li> </ol>				
12.2		0050412 - GRACE SUB TO NZIMANDE UB RANK, INTO AND ALONG P54, INTO R34, RIGHT INT(	O P251 AND P	ROCEED TO NZIMANDE MINE AND RETURN.	
12.3	2207GY2207GY0	0050413 - GRACE SUB TO NZIMANDE UB RANK, INTO AND ALONG P54, INTO R34, RIGHT INT(			
12.4	2207GY2206KU10047656 - NQUTU TO DURBAN FROM NQUTHU TAXI RANK INTO AND ALONG R68 TO BABANANGO, RIGHT INTO R34, PASSING THROUGH MELMOTH, RIGHT INTO R66 PASSING THROUGH ESHOWE, PROCEED ALONG R66, RIGHT INTO R102 TO NGINGINDLOVU AND PROCEED TO STANGER ALONG R102, PASSING THROUGH STANGER AND TO N2, RIGHT INTO R102/N2 AND PROCEED DIRECT TO DURBAN INTO R102 INTO UMNGENI ROAD (R102) SETTING DOWN AT DURBAN STATION AND PROCEED ALONG UMNGENI ROAD INTO SOLDIERS WAY, RIGHT INTO LEOPOLD STREET, LEFT INTO MARKET STREET, RIGHT INTO ALICE STRIEET, RIGHT INTO ALBERT STREET, RIGHT INTO ALICE NO WINCE AVENUE, NATION AND PROCEED ALONG WARWICK AVENUE, RIGHT INTO ALICE STRIEET, LEFT INTO ALBERT STREET, RIGHT INTO UMNGENI ROAD AND RETURN TO NQUTHU ALONG THE FORWARD ROUTE IN REVERSE.				
12.5	FROM NQUTHU NEWCASTLE,IN			R,INTO R34(P41),INTO R37,LEFT INTO N11 AND PROCEED TO NEWCASTLE TAXI RANK RETURN TO NQUTHU ALONG THE	
12.6	FROM NQUTHU	0047669 - NQUTHU TO EMONDLO TO EMONDLO TAXI RANK ALONG P54,TURN OFF AT M/ FURN ALONG THE FORWARD ROUTE IN REVERSE.	ASONDO CRO	SSING WHICH BECOMES R9 PICKING UP AND DROPPING OFF EN	
12.7	FROM NQUTHU BECOMES R14 /	AND PROCEED TO JUNCTION OF VRYHEID AND MELMO	OTH ROADS W	ECOMES R9,PROCEED ALONG MONDLO/GOBINSIMBI WHICH HICH BECOMES R43 AND PROCEED TO UTRECHT STREET IN ( AND RETURN ALONG THE FORWARD ROUTE IN REVERSE.	
12.8		0047677 - NQUTHU TO NKANDLA			
		TAXI RANK INTO AND ALONG R68 TO FORT LOUIS,INTO ROUTE IN REVERSE.	O AND ALONG	P50-3 STRAIGHT TO NKANDLA TAXI RANK AND RETURN ALONG	
12.9	2207GY1205GJ10047654 - NQUTU TO JOHANNESBURG FROM NQUTHU TAXI RANK R66 PROCEED TO MNYANDU CROSSING TURN LEFT TO R33/R68 BYPASS DUNDEE ALONG VICTORIA STREET, INTO KAREL LANDMAN, JOINING R68, RIGHT INTO AND LONG N11, BY PASS NEWCASTLE AND PROCEEDING THROUGH VOLKRUST ALONG JOUBERT STREET INTO DAN PIENAAR STREET (R543) INTO AND ALONG R23 TO STANDERTON, PASS ING THROUGH STANDERTON, ALONG BOTHA STREET, LOMBARD STREET, KROG STREET INTO R23 BY PASSING GREYLINGSTAD AND BALFOUR TOWARDS HEIDELBERG, TURN RIGHT INTO N3, PROCEED DIRECT INTO VOSLOORUS TAXI RANK AND PROCEED INTO AND ALONG N17 TO GERMISTON TAXI RANK, OFF LOADING ONLY AND PROCEED DIRECT TO M2 INTO AND ALONG N12, PEASE ROAD INTO BARA CITY TAXI RANK AND RETURN INTO NQUTHU ALONG THE FORWARD ROUTE IN REVERSE.				
12.10	2207GY1205GJ1 FROM NQUTU T	0047655 - NQUTU TO JOHANNESBURG CBD AXI RANK INTO R34 TO BLOODRIVER, BYPASSING UTR	ECHT, RIGHT	INTO N11 AND PROCEED AS IN ROUTE (JOHANNESBURG)	
12.11	FROM NQUTHU	0047657 - NQUTU TO EMPANGENI TAXI RANK ALONG THE SAME ROUTE AS IN 3ABOVE,U OMES MAIN ROAD AND PROCEED DIRECT TO EMPANO		NI ALONG R66 AT KWALINI TURN LEFT INTO AND ALONG IK AND RETURN THE FORWARD ROUTE IN REVERSE.	
12.12		0047658 - NQUTHU TO DUNDEE			
	RETURN TO NQ	UTHU ALONG THE FORWARD ROUTE IN REVERSE.	VICTORIA ST	REET, RIGHT INTO SMITH STREET INTO DUNDEE TAXI RANK AND	
12.13	FROM NQUTHU	3047659 - NQUTU TO NONDWENI TAXI RANK TO NONDWENI TAXI RANK ALONG MAIN RC G DOWN PASSENGERS EN ROUTE.	)AD (P36-2 AN	D RETURN ALONG THE FORWARD ROUTE IN REVERSE.(PICKING	

		transport Department:	GAZETTE LGKZNG47-2023-FEB
	MARKANE AND	Transport <b>Province of KwaZulu-Natal</b>	REGION: ALL
2.14	FROM NONDWE R34 AND PROCE		ROCEED TO MONDLO - VRYHEID ROAD CROSSING WHICH IS R17, TURN LEFT INTO URCH STREET AND TURN LEFT INTO VRYHEID TAXI RANK AND RETURN ALONG
2.15	2207GY2206YH1	0047661 - NQUTHU TO ULUNDI	
	T-JUNCTION FR		G R68 TO BABANANGO ALONG R68, TURN LEFT TO GRAVEL ROAD P432 DOWN TO A R34, LEFT INTO AND ALONG R66 INTO ULUNDI TAXI RANK AND RETURN WITH SOME
2.16	2207GY2202DH1	0047662 - NQUTHU TO LADYSMITH	
	KAREL LANDMA	N STREET, JOINING R68 AND PROCEED ALONG R68	O R33 TO DUNDEE, PASSING THROUGH DUNDEE ALONG VICTORIA STREET, INTO 3, BYPASSING GLENCOE, LEFT INTO ALONG N11-2 TO LADYSMITH. AT THE FIRST ROAD TAXI RANK AND RETURN ALONG THE FORWARDS ROUTE IN REVERSE
2.17	2207GY22068T1	0047663 - NQUTHU TO PIETERMARITZBURG	
	BECOMES R33/F BYPASSING COL OFF-RAMP, RIG	R68 VIA GLENCOE R1YSMITH TURN LEFT AT THE FII LENSO INTO N3 AND PROCEED DIRECT TO PIETER	MITH. UPON ENTERING LAD TO PIETERMARITZBURG VIA DUNDEE VIA WHICH RST TRAFFIC LIGHT INTO AND ALONG R44 INTO P325 BECOMING P544,INTO R103 WARITZBURG. ENTERING PIETERMARITZBURG LEFT INTO THE CHURCH STREET HE APPROVED TAXI RANK OFF CHURCH STREET AND RETURN ALONG THE
2.18	FROM NQUTHU	00047664 - NQUTU TO QHUDENI TAXI RANK INTO AND ALONG R68 AND AND TURN I WARD ROUTE IN REVERSE.	RIGHT INTO P16/3 TO P32 KWABALOYI QHUDENI AND RETURN TO NQUTHU WITH
2.19		)0047665 - SIBONGILE TO NQUTU LE ALONG L1993 INTO R68 AND PROCEED INTO NQU	JTHU TAXI RANK AND RETURN.
2.20	2207GY2207GY0	00047666 - MABULULWANE TO NQUTU	O R68 AND PROCEED TO NQUTHU TAXI RANK AND RETURN.
2.21	FROM KWAMBA	00047672 - ZICOLE TO NQUTU THA TRADING STORE INTO AND ALONG D1347,RIGH TE IN REVERSE.	HT INTO P54 AND PROCEED TO NQUTHU TAXI RANK AND RETURN ALONG THE
2.22			R68 AND PROCEED TO NQUTHU TAXI RANK AND RETURN ALONG THE FORWARD
2.23		)0047674 - SILUTSHANA TO NQUTU ANA SUB RANK INTO AND ALONG R68 TO NQUTHU <sup>-</sup>	TAXI RANK AND RETURN ALONG THE FORWARD ROUTE IN RESERVE
2.24		)0047675 - HLATHI DAM TO NQUTU IAM SUB RANK INTO AND ALONG R68 TO NQUTHU T	AXI RANK AND RETURN ALONG THE FORWARD ROUTE IN RESERVE.
2.25	FROM ISANDLW	00047676 - ISANDLWANA TO NQUTHU IANA SUB RANK INTO AND ALONG P58,TURN LEFT II TE IN REVERSE.	NTO R68 AND PROCEED TO NQUTHU TAXI RANK AND RETURN ALONG THE
2.26			0 R68 AND PROCEED TO NQUTHU TAXI RANK AND RETURN ALONG THE FORWARD
2.27		0050375 - MABULULWANE TO NQUTU LWANE SUB TAXI RANK INTO AND ALONG D1297 INT	O R68 AND PROCEED TO NQUTHU TAXI RANK AND RETURN.
2.28		0050409 - HLAZAKAZI TO NQUTHO ZI SUB TAXI RANK INTO AND ALONG D1362, INTO R	68 AND PROCEED TO NQUTHU TAXI RANK AND RETURN.
2.29		0050410 - MBOKODWENI TO NQUTU WE TO NQUTHU INTO AND ALONG L1992, INTO R68	PROCEED TO NOUTHU TAXI RANK AND RETURN.
2.30		)0050411 - GRACE SUB TO NQUTU UB RANK INTO AND ALONG P53 TO NQUTHU TAXI F	ANK AND RETURN.
2.31		0050414 - GRACE SUB TO MONDLO UB RANK TO MONDLO ALONG P411 AND RETURN.	
2.32	FROM GRACE S	00050415 - GRACE SUB TO DUNDEE UB RANK TO DUNDEE, INTO AND ALONG P54, LEFT HE DUNDEE TAXI RANK AND RETURN.	INTO AND ALONG P34-2, INTO P33 INTO VICTORIA STREET, RIGHT INTO SMITH
2.33			IT INTO AND ALONG P34-2, INTO KERK –CHURCH STREET, TO THE VRYHEID TAXI
2.34	FROM GRACE S	00050417 - GRACE SUB TO KINGSLEY UB RANK TO KINGSLEY, INTO AND ALONG P54 TO E I RANK AND RETURN.	3LOODRIVER, LEFT INTO P34-2, INTO P33, LEFT INTO KINGSLEY, INTO AN
2.35	2207GY2207GY0	00050418 - GRACE SUB TO UTRECHT	

		transport		GAZETTE		
2		Department:				
4		Transport Province of KwaZulu-Natal		REGION: ALL		
4	Application Num	nber: APP0151187	0)	Gazette Number: LGKZNG47-2023-FEB		
1) 3)	Applicant: MB M		2) 4)	Applicant Address:		
	ID NO. 53120802 Association: NO	246089 QUTHU DISTRICT PIONEERS TAXI ASSOC.	,	PO BOX 436 NQUTHU		
				3135		
5)	Existing Licence ID NO. NOT APP	e Holder: NOT APPLICABLE PLICABLE	6)	Existing Licence Holder Address: NOT APPLICABLE		
7)	Type of applicat	tion: NEW OPERATING LICENCE	8)	Operating Licence Number: LGKZN0203000568		
9)	Vehicle Type: M		10)	1 X 15 (SEATED) + 0 (STANDING)		
11) 12.1	Region: UMZIN	00050419 - CONDITIONS/RESTRICTIONS				
	<ol> <li>PASSENGERS MAY BE PICKED UP AND / OR SET DOWN ONLY DESIGNATED TAXI RANKS OR TAXI STOPS, WHICH SHALL EXCLUDE BUS STOPS.</li> <li>ON THE INBOUND TRIP TO DURBAN, PIETERMARITZBURG, EMPANGENI, NEWCASTLE, VRYHEID, DUNDEE, LADYSMITH, AND JOHANNESBURG NC PASSENGERS MAY BE PICKED UP ON ROUTE FROM LEAVING THE MAGISTERIAL OF NOUTHU UNTIL REACHING THE DESTINATION RANK.</li> <li>ON THE RETURN TRIP TO NQUTHU, NO PASSENGERS MAY BE SET DOWN UNTIL REACHING THE MAGISTERIAL DISTRICT OF NOUTHU.</li> <li>ENTRY OR RANKING ON PRIVATE PROPERTY IS NOT PERMITTED WITHOUT THE WARITENPERMISSION OF THE LANDLORD, A COPY OF WHICH MUST BE SUPPLIED TO THE BOARD BEFORE UPLIFTING THE OPERATING LICENCE</li> <li>WITHOUT HAVING ENTERED INTO AN AGREEMENT WITH THE OTHER OPERATORS ON A COMMON ROUTE, AS CONTEMPLATED BY SECTION 88 ((B) OF ACT 22 OF 2000, PICKING UP OR SETTING DOWN OF PASSENGERS ON SUCH ROUTE IS NOT PERMITTED. A COPY OF SUCH AGREEMENT MU BE SUPPLIED TO THE BOARD.</li> <li>A RANKS, WHETHER ON-STREET OR OFF-STREET, ONLY THE TAXIS THAT CAN BE ACCOMMODATED IN THE DEMARCATED AREA MAY OCCUPY THE RANK, EXCESS VEHICLES MUST HOLD ELSEWHERE AT DESIGNATED HOLDING ARREARS.</li> <li>RANK PERMITS OR LETTERS OF AUTHORITY MUST BE PRODUCED WHEN UPLIFTING, IN RESPECT OF ALL RANKS IN MUNICIPAL ARREARS, IN PARTICULAR MAJOR TOWNS AND CITIES AND IN PARTICULAR IN RESPECT OF INTER-PROVINCIAL DESTINATIONS.</li> <li>THE VEHICLE MUST BE COVERED BY MOTOR VEHICLE INSURANCE AS WELL AS PERSONAL LIABILITY INSURANCE.</li> <li>THE ALLOCATION OF ANY ROUTE OR PORTION OF HE ROUTE IS SUBJECT TO THE CONDITION THEREOF WILL, OR HAS CAUSED CONFLI DUE TO THE CONFLOR ON SA A RESULT OF AN EACOMED BE NAPPROVED BASED ON INCORRECT OR FLASE INFORMATION SUPPLIED TO THE BOARD.</li> </ol>					
12.2	2207GY2207GY0 PASSENGERS E		THE PROVID	ICE OF KZN ONLY. NO PICKING UP OR SETTING DOWN OF		
12.3	2207GY2207GY00050412 - GRACE SUB TO NZIMANDE FROM GRACE SUB RANK, INTO AND ALONG P54, INTO R34, RIGHT INTO P251 AND PROCEED TO NZIMANDE MINE AND RETURN.					
12.4		0050413 - GRACE SUB TO NZIMANDE UB RANK, INTO AND ALONG P54, INTO R34, RIGHT INTO	P251 AND P	ROCEED TO NZIMANDE MINE AND RETURN.		
12.5	FROM NQUTHU THROUGH ESHO STANGER AND STATION AND P SMITH STREET,	DWE, PROCEED ALONG R66,RIGHT INTO R102 TO NGINO TO N2,RIGHT INTO R1020/N2 AND PROCEED DIRECT TO ROCEED ALONG UMNGENI ROAD INTO SOLDIERS WAY,	GINDLOVU A DURBAN IN RIGHT INTC NUE TAXI RA	,PASSING THROUGH MELMOTH, RIGHT INTO R66 PASSING ND PROCEED TO STANGER ALONG R102,PASSING THROUGH FO R102 INTO UMNGENI ROAD (R102) SETTING DOWN AT DURBAN LEOPOLD STREET, LEFT INTO MARKET STREET,RIGHT INTO NK AND RETURN ALONG WARWICK AVENUE, RIGHT INTO ALICE NQUTHU ALONG THE FORWARD ROUTE IN REVERSE.		
12.6	FROM NQUTHU	TO ALLEN STREET AT THE LAST ROBOT TURN LEFT AND	Blood Rive D Right to	R,INTO R34(P41),INTO R37,LEFT INTO N11 AND PROCEED TO NEWCASTLE TAXI RANK RETURN TO NQUTHU ALONG THE		
12.7	FROM NQUTHU	0047669 - NQUTHU TO EMONDLO TO EMONDLO TAXI RANK ALONG P54,TURN OFF AT MA: TURN ALONG THE FORWARD ROUTE IN REVERSE.	SONDO CRC	SSING WHICH BECOMES R9 PICKING UP AND DROPPING OFF EN		
12.8	2207GY2207J510	0047671 - NQUTHU TO VRYHEID				
	BECOMES R14 A	AND PROCEED TO JUNCTION OF VRYHEID AND MELMO	TH ROADS W	BECOMES R9,PROCEED ALONG MONDLO/GOBINSIMBI WHICH HICH BECOMES R43 AND PROCEED TO UTRECHT STREET IN K AND RETURN ALONG THE FORWARD ROUTE IN REVERSE.		
12.9		0047677 - NQUTHU TO NKANDLA				
	THE FORWARD	ROUTE IN REVERSE.	AND ALONG	P50-3 STRAIGHT TO NKANDLA TAXI RANK AND RETURN ALONG		
12.10	FROM NQUTHU LANDMAN, JOIN DAN PIENAAR S KROG STREET I VOSLOORUS TA AND ALONG N12	2207GY1205GJ10047654 - NQUTU TO JOHANNESBURG FROM NQUTHU TAXI RANK R66 PROCEED TO MNYANDU CROSSING TURN LEFT TO R33/R68 BYPASS DUNDEE ALONG VICTORIA STREET, INTO KAREL LANDMAN, JOINING R68, RIGHT INTO AND LONG N11, BY PASS NEWCASTLE AND PROCEEDING THROUGH VOLKRUST ALONG JOUBERT STREET INTO DAN PIENAAR STREET (R543) INTO AND ALONG R23 TO STANDERTON,PASSING THROUGH STANDERTON, ALONG BOTHA STREET, LOMBARD STREET, KROG STREET INTO R28 BY PASSING GREYLINGSTAD AND BALFOUR TOWARDS HEIDELBERG, TURN RIGHT INTO N3, PROCEED DIRECT INTO VOSLOORUS TAXI RANK AND PROCEED INTO AND ALONG N17 TO GERMISTON TAXI RANK, OFF LOADING ONLY AND PROCEED DIRECT TO M2 INTO AND ALONG N12, PEASE ROAD INTO BARA CITY TAXI RANK AND RETURN INTO NQUTHU ALONG THE FORWARD ROUTE IN REVERSE.				
12.11		0047655 - NQUTU TO JOHANNESBURG CBD AXI RANK INTO R34 TO BLOODRIVER, BYPASSING UTRE	CHT,RIGHT	INTO N11 AND PROCEED AS IN ROUTE (JOHANNESBURG)		
12.12	FROM NQUTHU	0047657 - NQUTU TO EMPANGENI TAXI RANK ALONG THE SAME ROUTE AS IN 3ABOVE,UP OMES MAIN ROAD AND PROCEED DIRECT TO EMPANG		NI ALONG R66 AT KWALINI TURN LEFT INTO AND ALONG NK AND RETURN THE FORWARD ROUTE IN REVERSE.		
12.13		0047658 - NQUTHU TO DUNDEE				
10.14	RETURN TO NQ	UTHU ALONG THE FORWARD ROUTE IN REVERSE.	/ICTORIA ST	REET, RIGHT INTO SMITH STREET INTO DUNDEE TAXI RANK AND		
12.14	2207GY2207J510047659 - NQUTU TO NONDWENI FROM NQUTHU TAXI RANK TO NONDWENI TAXI RANK ALONG MAIN ROAD (P36-2 AND RETURN ALONG THE FORWARD ROUTE IN REVERSE.(PICKING UP AND SETTING DOWN PASSENGERS EN ROUTE.					

		<b>transport</b> Department: Transport	GAZETTE LGKZNG47-2023-FEB		
	ANTIGUNE SAUTH	Province of KwaZulu-Natal	REGION: ALL		
12.15	FROM NONDWE R34 AND PROCE		PROCEED TO MONDLO - VRYHEID ROAD CROSSING WHICH IS R17, TURN LEFT INTO HURCH STREET AND TURN LEFT INTO VRYHEID TAXI RANK AND RETURN ALONG		
12.16	2207GY2206YH1	0047661 - NQUTHU TO ULUNDI			
	FROM NOUTHU TAXI RANK TO ULUNDI TAXI RANK PROCEED ALONG R68 TO BABANANGO ALONG R68, TURN LEFT TO GRAVEL ROAD P432 DOWN TO A T-JUNCTION FROM VRYHEID TO MELMOTH (R34) RIGHT INTO AND R34, LEFT INTO AND ALONG R66 INTO ULUNDI TAXI RANK AND RETURN WITH SOME PASSENGERS ALONG THE FORWARD ROUTE IN RESERVE.				
12.17	2207GY2202DH1	0047662 - NQUTHU TO LADYSMITH			
	KAREL LANDMA	N STREET, JOINING R68 AND PROCEED ALONG R	ITO R33 TO DUNDEE, PASSING THROUGH DUNDEE ALONG VICTORIA STREET, INTO 68, BYPASSING GLENCOE, LEFT INTO ALONG N11-2 TO LADYSMITH. AT THE FIRST G ROAD TAXI RANK AND RETURN ALONG THE FORWARDS ROUTE IN REVERSE		
12.18	2207GY22068T1	0047663 - NQUTHU TO PIETERMARITZBURG			
	BECOMES R33/F BYPASSING CO OFF-RAMP, RIG	R68 VIA GLENCOE R1YSMITH TURN LEFT AT THE F LENSO INTO N3 AND PROCEED DIRECT TO PIETE	SMITH. UPON ENTERING LAD TO PIETERMARITZBURG VIA DUNDEE VIA WHICH IRST TRAFFIC LIGHT INTO AND ALONG R44 INTO P325 BECOMING P544,INTO R103 RMARITZBURG. ENTERING PIETERMARITZBURG LEFT INTO THE CHURCH STREET IHE APPROVED TAXI RANK OFF CHURCH STREET AND RETURN ALONG THE		
12.19	FROM NQUTHU	00047664 - NQUTU TO QHUDENI TAXI RANK INTO AND ALONG R68 AND AND TURM WARD ROUTE IN REVERSE.	I RIGHT INTO P16/3 TO P32 KWABALOYI QHUDENI AND RETURN TO NQUTHU WITH		
12.20		) 0047665 - SIBONGILE TO NQUTU LE ALONG L1993 INTO R68 AND PROCEED INTO NO	QUTHU TAXI RANK AND RETURN.		
12.21	2207GY2207GY0	00047666 - MABULULWANE TO NQUTU	ITO R68 AND PROCEED TO NQUTHU TAXI RANK AND RETURN.		
12.22	FROM KWAMBA	00047672 - ZICOLE TO NQUTU THA TRADING STORE INTO AND ALONG D1347,RI( TE IN REVERSE.	GHT INTO P54 AND PROCEED TO NQUTHU TAXI RANK AND RETURN ALONG THE		
12.23			O R68 AND PROCEED TO NQUTHU TAXI RANK AND RETURN ALONG THE FORWARD		
12.24	FROM SILUTSH		TAXI RANK AND RETURN ALONG THE FORWARD ROUTE IN RESERVE		
12.25		)0047675 - HLATHI DAM TO NQUTU IAM SUB RANK INTO AND ALONG R68 TO NQUTHU	TAXI RANK AND RETURN ALONG THE FORWARD ROUTE IN RESERVE.		
12.26	FROM ISANDLW	0047676 - ISANDLWANA TO NQUTHU ANA SUB RANK INTO AND ALONG P58,TURN LEFT TE IN REVERSE.	INTO R68 AND PROCEED TO NQUTHU TAXI RANK AND RETURN ALONG THE		
12.27			O R68 AND PROCEED TO NQUTHU TAXI RANK AND RETURN ALONG THE FORWARD		
12.28		0050375 - MABULULWANE TO NQUTU LWANE SUB TAXI RANK INTO AND ALONG D1297 II	ITO R68 AND PROCEED TO NQUTHU TAXI RANK AND RETURN.		
12.29		0050409 - HLAZAKAZI TO NQUTHO ZI SUB TAXI RANK INTO AND ALONG D1362, INTO	R68 AND PROCEED TO NOUTHU TAXI RANK AND RETURN.		
12.30		0050410 - MBOKODWENI TO NQUTU WE TO NQUTHU INTO AND ALONG L1992, INTO R6	8 PROCEED TO NQUTHU TAXI RANK AND RETURN.		
12.31	2207GY2207GY0	00050411 - GRACE SUB TO NQUTU UB RANK INTO AND ALONG P53 TO NQUTHU TAXI			
12.32		0050414 - GRACE SUB TO MONDLO UB RANK TO MONDLO ALONG P411 AND RETURN			
12.33	FROM GRACE S	00050415 - GRACE SUB TO DUNDEE UB RANK TO DUNDEE, INTO AND ALONG P54, LEF HE DUNDEE TAXI RANK AND RETURN.	T INTO AND ALONG P34-2, INTO P33 INTO VICTORIA STREET, RIGHT INTO SMITH		
12.34			HT INTO AND ALONG P34-2, INTO KERK -CHURCH STREET, TO THE VRYHEID TAXI		
12.35	FROM GRACE S	00050417 - GRACE SUB TO KINGSLEY UB RANK TO KINGSLEY, INTO AND ALONG P54 TC I RANK AND RETURN.	BLOODRIVER, LEFT INTO P34-2, INTO P33, LEFT INTO KINGSLEY, INTO AN		
12.36		0050418 - GRACE SUB TO UTRECHT UB TAXI BANK, INTO AND ALONG P54, INTO B34 (f	241), AND PROCEED TO UTRECHT, LEFT INTO UTRECHT TAXI RANK AND RETURN.		

		<b>transport</b> Department: Transport Province of KwaZulu-Natal		GAZETTE LGKZNG47-2023-FEB REGION: ALL
1)	Application Nun	<b>ber:</b> APP0151192	2)	Gazette Number: LGKZNG47-2023-FEB
3)	Applicant: MP N ID NO. 44070554	NGOMEZULU	2) 4)	Applicant Address: P O BOX 1968 NEWCASTLE KWA-ZULU NATAL 2940
5)	Existing Licence ID NO. NOT APP	• Holder: NOT APPLICABLE LICABLE	6)	Existing Licence Holder Address: NOT APPLICABLE
7)	Type of applicat	ion: NEW OPERATING LICENCE	8)	Operating Licence Number: NOTAVAILABLE
9)	Vehicle Type: M		10)	1 X 14 (SEATED) + 0 (STANDING)
11)	Region: AMAJUI		,	
12.1	2100F521004P10	057664 - NEWCASTLE TO DUNDEE.		
	STREET, TURN F STRAIGHT VIA H SAME ROUTE TO	RIGHT ENTER ALLEN STREET, PROCEED TURN LEFT TO UTTERNSPRUT TURN LEFT TO DUNDEE ENTER LANDM ) NEWCASTLE.	N11 PROCE	ENTER VOORTREKKER STREET TURN LEFT TO KIRKLAND ED STRAIGHT TURN LEFT TO R621 VIA NDH ENTER PROCEED TURN LEFT ENTER DUNDEE APPROVED TAXI RANK RETURN WITH
12.2	FROM MADADEM VOORTREKKER LEFT INTO N11 F INTERSECTION BP GARAGE ON STRAIGHT VIA M	ROAD PROCEED STRAIGHT TURN RIGHT TO P483 ROAD ENTER R34 ROAD PROCEED STRAIGHT TURN LEFT AT E ROAD TO VRYHEID, TURN RIGHT AT CROSS ROADS BE	IT AT ALLEN VIA BLAAUE BLOODRIVEI FORE ENTE PROCEED S	STREET PROCEED STRAIGHT VIA ARBOR PARK SUBURB, TURN JOSCH OSIZWENI TO UTRECHT, TURN RIGHT AT UTRECHT ROAD R ENTER R33 ROAD AND R34 PROCEED STRAIGHT VIA STILWATER RING VRYHEID PROCEED ON R34 ROAD VIA VRYHEID PROCEED TRAIGHT ON R34 ENTER EMPANGENI MAIN ROAD TURN RIGHT AT
12.3	FROM NEWCAS TURN RIGHT EN	057627 - NEWCASTLE TO LADYSMITH. I'LE APPROVED TAXI RANK PROCEED ACROSS TERMINI TER ALLEN STREET, TURN RIGHT TO N11 JOIN CRAWCI ROUTE TO NEWCASTLE.	US STREET HAW STREE	ENTER VOORTREKKER STREET TURN LEFT AT KIRKLAND STREET, T, TURN LEFT ENTER LADYSMITH APPROVED TAXI RANK RETURN
12.4	FROM NEWCAS TURN RIGHT TO	N11, TURN LEFT TO HELPMEKKAR, TURN TO PETERS F	ROAD, TURN	LEFT TO KIRKLAND STREET, TURN RIGHT ENTER ALLEN STREET, RIGHT TO COLENSE ROAD, TURN LEFT TO R103, ENTER RT TAXI RANK. RETURN WITH THE SAME ROUTE TO NEWCASTLE.
12.5	FROM NEWCAS STREET, TURN F INDUSTRIAL, TU		N LEFT TO H	
12.6	MADADENI TO S FROM MADADEN UTRECHT, TURN RIVER ENTER R STRAIGHT VIA B ENTER R618 RO	I RIGHT AT UTRECHT ROAD INTERSECTION ENTER R34 33 AND R34 TO VRYHEID PROCEED STRAIGHT AT CROS HEKUZULU TOWNSHIP ENTER R69 ROAD LOUWSBURG.	ROAD PRO S ROADS B , PROCEED	LEFT ROAD INTERSECTION ENTER P483 ROAD, VIA OSIZWENI TO SEED STRAIGHT VIA NHLAZADELO SCHOOL, TURN LEFT AT BLOOD FFORE REACHING VRYHEID ON REACHING R34 ROAD PROCEED STRAIGHT VIA DRIEFONTEIN, VIA CORONATION, TURN RIGHT OWN PROCEED STRAIGHT ENTER NONGOMA TAXI RANK, RETURN
12.7	FROM APPROVE KIRKLAND STRE RIGHT INTO P48	ET, TURN RIGHT AT ALLEN STREET PROCEED STRAIGH 3 ROAD VIA OSIZWENI ROAD TO UTRECHT, TURN RIGH 7 CROSSROAD PROCEED ACROSS R33 ROAD ENTER P	IT, VIA ARBO T AT UTREC	NUS STREET INTO VOORTREKKER STREET, TURN LEFT AT 3R PARK SUBURB, TURN LEFT ENTER N11 ROAD THEN TURN HT ROAD INTERSECTION ENTER R34 ROAD. PROCEED STRAIGHT NQUTHU APPROVED TAXI RANK DESTINATION, RETURN SAME
12.8	FROM APPROVE KIRKLAND STRE INTO P483 ROAL BLOOD RIVER P	ET, TURN RIGHT AT ALLEN STREET PROCEED STRAIGH VIA OSIZWENI TO UTRECHT, TURN RIGHT AT UTRECH	IT, VIA ARBO T ROAD INTE AD TO NQUT	NUS STREET INTO VOORTREKKER STREET, TURN LEFT AT DR PARK SUBURB. TURN LEFT ENTER N11 ROAD, TURN RIGHT ERSECTION ENTER ROAD R34 ROAD. PROCEED STRAIGHT AT HU, TURN LEFT AT KWAGRACE SHOPPING CENTRE PROCEED ETURN SAME ROUTE TO NEWCASTLE.
12.9	FROM NEWCAS ACROSS TERMII PROCEED STRA TURN LEFT AT C	NUS STREET, INTO VOORTREKKER STREET, TURN LEFT IGHT VIA ARBOR PARK SUBURBS, TURN LEFT ENTER N	FAT KIRKLA 11 ROAD PF N THE SAME	M NEWCASTLE TAXI RANK IN NEWCASTLE PROCEED STRAIGHT ND STREET, TURN RIGHT AT ALLAN STREET (MAIN STREET) OCEED STRAIGHT, TURN RIGHT INTO P483 PROCEED STRAIGHT ROAD TO CAVERN ROBOT, TURN LEFT AT ROBOT, ENTER P483 N ENTER R34 ROAD PROCEED.
12.10	FROM NEWCAS (MAIN STREET) OSIZWENI, UTRE INTERSECTION PROCEED ON R	PROCEED STRAIGHT TO ARBOR PARK SUBURB TURN L ECHT TURN RIGHT AT UTRECHT ROAD INTERSECTION B ENTER R33 AND R34 PROCEED STRAIGHT TO STILWAT	eft enter Enter R34 F Er BP gara Iwsburg ti	URN LEFT AT KIRKLAND STREET TURN RIGHT AT ALLEN STREET N11 ROAD, PROCEED STRAIGHT TURN RIGHT INTO R483 TO ROAD PROCEED STRAIGHT TURN LEFT AT BLOODRIVER ROAD GE TURN RIGHT AT CROSS ROAD BEFORE REACHING VRYHEID JRN LEFT AT ROAD INTERSECTION ENTER R66 ROAD TO MAGUDU, TURN SAME ROUTE TO NEWCASTLE.
12.11	2202BQ2207B500	0057663 - NEWCASTLE TO UTRECHT		
				KLAND STREET AND TURN LEFT TO 31 ALLEN STREET AND TURN ECHT INTO APPROVED TAXI RANK AND RETURN BACK USING THE

		twonenout		0 A 75775
2 Me		transport		GAZETTE
Sh		Department: Transport		LGKZNG47-2023-FEB
	State of the second second second second second second second second second second second second second second second second second second second second second second second second second second second second second second second second second second second second second second second second second second second second second second second second second second second second second second second second second second second second second second second second second second second second second second second second second second second second second second second second second second second second second second second second second second second second second second second second second second second second second second second second second second second second second second second second second second second second second second second second second second second second second second second second second second second second second second second second second second second second second second second second second second second second second second second second second second second second second second second second second second second second second second second second second second second second second second second second second second second second second second second second second second second second second second second second second second second second second second second second second second second second second second second second second second second second second second second second second second second second second second second second second second second second second second second second second second second second second second second second second second second second second second second second second second second second second second second second second second second second second second second second second second second second second second second second second second second second second second second second second second second second second second second second second second sec	Province of KwaZulu-Natal		REGION: ALL
12.12	FROM NEWCAS KIRKLAND STRE STRAIGHT, TUR STRAIGHT, TUR PROCEED STRA	EET, TURN RIGHT AT ALLEN STREET PR N RIGHT INTO P483 VIA OSIZWENI TO U N LEFT AT BLOOD RIVER ENTER R33 R(	SBURG CROSS TERMINUS STREET INTO VOORTREKKEF OCEED STRAIGHT VIA ARBOR PARK SUBURB, TI TRECHT, TURN RIGHT AT UTRECHT ROAD INTEF DAD AND R34 PROCEED STRAIGHT TO VRYHEID RSBURG TURN RIGHT AT KRUGER STREET PRO	URN LEFT ENTER N11 ROAD PROCEED RSECTION ENTER R34 ROAD PROCEED , TURN LEFT AT STILWATER BP GARAGE
12.13	FROM MADADER COLLEGE, MAGI KWASBALI TAVE STRAIGHT TO B INGAGANE ROA (MATUKUSA) RC NEWCASTLE IN	ISTRATE OFFICE. OR FROM MADADENI ERN (BETWEEN 2 AND 3), TURN LEFT MI P GARAGE, AMAJUBA DISTRICT MUNIC D INTERSECTION. TURN RIGHT AT THE DBOT PROCEED STRAIGHT TO RAILWAY TO ARBOR PARK TOWN HOUSES, PROO CER STREET PROCEED ACROSS TERMI	ICASTLE RN LEFT INTO BEER WHOLESALE, TURN RIGHT / LIBRARY, TURN RIGHT TO ROAD INTERSECTION ETHODIST CHURCH, PROCEED TO SECTION 1 CL IPALITY OFFICE, IKHWEZI SECTION/POLICE STA ROBOT CROSSING INGAGANE RIVER TO MATUK ' STATION KARBOCHEM. TURN LEFT ENTER ROA 'EED ON ALLEN STREET ENTER NEWCASTLE. TA NUS STREET ENTER APPROVED NEWCASTLE TA	I BETWEEN SECTION 2 AND 3, TURN LEFT TO LINIC, KHUZANI SHOPPING CENTRE, PROCEED TION, TURN RIGHT AT ROBOT, TURN RIGHT TO KUSA NEW TOWNSHIP AT KEYWAY MOTORS AD N11 AND RIGHT INTO ALLEN STREET TO JRN LEFT AT KIRKLAND STREET, TURN RIGHT
12.14	FROM MADADER BHEKUKUPHIW/ TO KWASBALI T MUNICIPALITY C ROBOT, ENTER TURN ENTER RI N11, TURN RIGH VOORTREKKER MADADENI TOW	A RESTAURANT, LEFT AT EHASHINI STC AVERN, TURN LEFT AT METHODIST CHI DFFICE, INTO IKHWEZI SECTION, TO MA ROAD 0483 FROM UTRECHT, OSIZWEN GHT ALLEN STREET AT KEYWAY MOTO IT AT ALLEN STREET TO NEWCASTLE, F STREET, PROCEED ACROSS TERMINU /NSHIP	D NEWCASTLE (SHENI AMHLOPHE TO ENYOKENI SECTION 3, TU PTO ST JOHN CHURCH, TURN RIGHT TOWARDS JRCH, TO CLINIC NO.1 AT SECTION 1 TO SECTIO DADENI POLICE STATION, TURN RIGHT AT ROBG TO NEWCASTLE, TURN RIGHT AT KEYWAY MOT RS PROCEED STRAIGHT, INTO RAILWAY STATIC PROCEED ON ALLEN STREET, TURN LEFT AT KIP S STREET ENTER APPROVED NEWCASTLE TAXI	S SHOPRITE CENTRE, RIGHT AT CLINIC NO.7, N1, TURN LEFT AT BP GARAGE, TO AMAJUBA DT, RIGHT AT INGAGANE INTERSECTION TORS TO EMABHODI, PROTECTION SERVICE NN, KARBOCHEM OFF-RAMP TURN LEFT ENTER KLAND STREET, TURN RIGHT AT
	ENTER N11, TUP	IT SAME AS ABOVE BUT AT KEYWAY MO RN RIGHT AT ALLEN STREET TO NEWCA	OTORS PROCEED STRAIGHT, TO RAILWAY STATI STLE, PROCEED STRAIGHT INTO ARBOR PARK ETURN SAME ROUTE TO MADADENI TOWNSHIP.	SUBURBS PROCEED ALONG TERMINUS
12.15	FROM ZENZELE FOR DEAF, TUR POLICE STATIOI TOWNSHIP. AT I AT ROBOT, PRO OFFICE, VIA KHI MADADENI POLI PROCEED STRA TEXTILE INDUST PROCEED TURM KHUZANI SHOPF	N LEFT CLINIC NO.5, SECTION5, VIA NT. N, TURN RIGHT TO INGAGANE INTERSE KEWAY MOTORS (MATUKUSA) ROBOT T DCEED. TURN LEFT AT CLINIC 3 SECTIO UZANI SHOPPING CENTER, LEFT AT BP ICE STATION ROBOT, PROCEED STRAIL NIGHT, TURN AT KEWAY MOTORS INTO TRIES OFFLOAD AND LOAD ALL AROUN & LEFT AT CLINIC 3 SECTION 3 VIA KWA PING CENTER, LEFT AT BP GARAGE VIA	EXTILE INDUSTRY) IADADENI HOSPITAL, TURN LEFT AT THOKOZA S DEEKO L. P. SCHOOL, TURN LEFT OR RIGHT AM/ CTION, TURN RIGHT AT THE ROBOT CROSSING URN RIGHT AT INTERSECTION BETWEEN 5 AND V 3 VIA KWASIBALI TAVERN, TURN LEFT AT METI GARAGE, VIA MAGISTRATE VIA AMAJUBA DISTR SAIT TURN RIGHT INTO P483 ROAD TO MATUKUS ASIPHEPHE ROAD PROCEED STRAIGHT ENTER / D TEXTILE INDUSTRIES OR RETURN WITH SAME SBALI TAVERN, LEFT AT METHODIST, VIA SECTIC NAGISTRATES OFFICE VIA AMAJUBA DISTRICT R RETURN WITH SAME ROUTE TO APPROVED C	AJUBA COLLEGE, VIA MAGISTRATE OFFICE, VIA INGAGANE RIVER, VIA MATUKUSA NEW 2 TOWARDS BEER WHOLESALE, TURN LEFT HODIST, VIA SECTION I, VIA AMAJUBA DISTRICT IICT, VIA IKHWEZI SECTION, TURN RIGHT AT A NEW SETTLEMENT (PICK AND DROP) ALBERT WESSELS DRIVE TO NEWCASTLE ROUTE TO MADADENI APPROVED TAXI RANK. DN 1, VIA AMAJUBA DISTRICT OFFICE, VIA VIA IKHWEZI SECTION, RIGHT AT MADADENI
12.16	2202BR2100F500	0057624 - MADADENI TO NEWCASTLE		
	RIGHT ENGULU LEFT AT LOKOT INTERSECTION, AT EYETHU MOO CENTRE ENTER CRIPPLE CENTE MAGISTRATES G MATUKUSA NEV EMABHODINI PF VIA KADBRO VE PROCEED STRA TURN LEFT AT K RANK. RETURN	BENI OR KUSAKUSA ENTER M-SECTION HWAYO BRICK & TILE SUPPLY, TURN R ENTER ROAD BETWEEN SECTION 7 (IC TORS SPARES, PROCEED STRAIGHT O' I ROAD BETWEEN SECTION 5 MADADEN E, VIA CIRCUIT OFFICE, VIA AMAJUBA 7 DFFICE, VIA MADADENI POLICE STATIO V SETTLEMENT, TURN RIGHT KEYWAY I 30CEED STRAIGHT VIA ENGINE GARAG HICLE TESTING ENTER HARDWICK STR NIGHT, TURN LEFT KINGS HOTEL ENTEF (IRKLAND STREET, TURN RIGHT AT VOO SAME ROUTE TO P1 SECTION7.	AKHULUKHULU SUPERMARKET, TURN LEFT AT 7, VIA EYAKHO SHOPPING COMPLEX PROCEED GHT AT EKHAMDUZELIQUOR STORE ENTER L S 0 AND SECTION 6, TURN LEFT PROCEED STRAIG N ROAD BETWEEN MADADENI HOSPITAL AND SE 11 HOSPITAL, PROCEED STRAIGHT TURN RIGHT I FECHNOLOGY CENTRE PROCEED STRAIGHT TURN N PROCEED STRAIGHT ACROSS ROBOT, TURN F COBOT ENTER ASIPHEPHE ROAD PROCEED STF E, PROCEED STRAIGHT ACROSS 4 WAY STOP T IEET, TURN OR PROCEED STRAIGHT, VIA VLAM C 1 HARDING STREET PROCEED STRAIGHT, TURN DRTREKKER STREET PROCEED STRAIGHT TERM	STRAIGHT VIA EKHAMDUZE STORE, TURN ECTION PROCEED, STRAIGHT TURN RIGHT, AT HT, VIA AMAZULU HIGH SCHOOL, TURN LEFT CTION 6, TURN LEFT AT ZENZELE SHOPPING ENTER ROAD SECTION 5 AND OPEN VELD, VIA RN LEFT, VIA AMAJUBA COLLEGE, VIA RIGHT ON P483 ROAD, TO NEWCASTLE, VIA RIGHT ON P483 ROAD, TO NEWCASTLE, VIA RIGHT TON P487 ROAD, TO NEWCASTLE, VIA URN RIGHT AT ROBOT INTO FARADAY STREET, CRESCENT TURN RIGHT AT HARDWICK STREET LEFT. ALLEN STREET PROCEED STRAIGHT,
12.17	K2NPR32000882	OL98657 - MADADENI TO NEWCASTLE I	MALL.	
	STREET, RIGHT MM1 STREET, P PASSENGERS, F MANGOSUTHU E MDLALOSE STR MANDELA ROAD	TO MP 1, PICK AND DROP, RIGHT TO M ICK UP PASSENGERS, RIGHT TO MAD 9 RIGHT TO UNNAMED STREET, PICK UP 1 BUTHELEZI ROAD, LEFT TO PRINCE SHI EET, LEFT TO AMAJUBA ROAD, PASS B	INGANE ROAD PROCEED TO MBALENHLE TRADI P1 STREET, PICK AND DROP, LEFT TO UNNAMED (NKOSI MMJ NGUBANE), PICK UP PASSENGERS PASSENGERS, LEFT TO MR15 STREET, PICK UP NGANGE ROAD, PICK UP PASSENGERS, RIGHT P PETROL STATION, PASS AMAJUBA DISTRICT M ZA, PICK AND DROP, LEFT TO N11, RIGHT TO ALL AME ROUTE TO MADADENI.	D STREET, PICK UP PASSENGERS, RIGHT TO , RIGHT TO UNNAMED STREET PICK UP PASSENGERS, RIGHT TO APARINCE TO NKOSI BHAMBATHA ROAD, LEFT TO DR. F IUNICIPALITY OFFICES, RIGHT TO DR.

	transport         Department:         Transport         Province of KwaZulu-Natal		GAZETTE LGKZNG47-2023-FEB REGION: ALL	
1)	Application Number: APP0151196	2)	Gazette Number: LGKZNG47-2023-FEB	
3)	Applicant: BB DLODLO ID NO. 6005140695084 Association: ESTCOURT DISTRICT TAXI ASSOCIATION	4)	Applicant Address: P.O BOX 1410 ESTCOURT 3310	
5)	Existing Licence Holder: NOT APPLICABLE ID NO. NOT APPLICABLE	6)	Existing Licence Holder Address: NOT APPLICABLE	
7)	Type of application: NEW OPERATING LICENCE	8)	Operating Licence Number: LGKZN0303000093	
9)	Vehicle Type: MINIBUS	10)	1 X 15 (SEATED) + 0 (STANDING)	
11)	Region: UTHUKELA			
12.1	2202EN2202EN00050196 - ESTCOURT - WEENEN FROM APPROVED TAXI RANK IN ESCOURT, ALEXANDRA STREET TO HARDING STREET, RIGHT INTO ALBERT STREET, INTO DRUMMOND STREET, INTO R103 TURN RIGHT INTO R74 (WEENEN), ENTER WEENEN INTO ADRIES PRETORIOUS STREET, INTO BELL STREET, JOIN VALLEY STREET, ENTER TAXI RANK OFFLOADING, LOADING AND RETURN ALONG FORWARD ROUTE ON REVERSE.			
12.2	KZPRERC2783310 - ESTCOURT TO THEMBALIHLE (NEW LOCAL ROU FROM AN APPROVED TAXI RANK IN ESTCOURT, TURN RIGHT TO ALI R74, TURN LEFTTO D489 PROCEED AND TURN LEFT TO THEMBELIHI PASSENGERS TO ESTCOURT.	EXANDRA STRE		

		<b>transport</b> Department: Transport Province of KwaZulu-Natal		GAZETTE LGKZNG47-2023-FEB REGION: ALL
1)	Application Num	iber: APP0151201	2)	Gazette Number: LGKZNG47-2023-FEB
-, I	Applicant: B PRI ID NO. 67091352 Association: TRI		4)	Applicant Address: 31 SILVER OAK AVENUE MOUNT EDGECOMBE 4340
	Existing Licence ID NO. NOT APP	Holder: NOT APPLICABLE LICABLE	6)	Existing Licence Holder Address: NOT APPLICABLE
7) .	Type of applicati	ion: NEW OPERATING LICENCE	8)	Operating Licence Number: LGKZN1403000268
9) '	Vehicle Type: MI	NIBUS TAXI	10)	1 X 9-16 (SEATED) + 0 (STANDING)
11)	Region: GREATE	ER NORTH		
	FROM RANK NO 126 MOSS STREET TURN RIGHT INTO WICK STREET PROCEED STRAIGHT INTO INANDA ROAD, PICK AND DROP TURN LEFT INTO COTTONWOOD DRIVE PICK AND DROP AT CIRCLE TURN LEFT ONTO MADRONA DRIVE, PICK AND DROP TURN LEFT INTO SOFTWOOD DRIVE, PICK AND DROP TURN RIGHT INTO TEAKWOOD DRIVE, PICK AND DROP TURN RIGHT INTO TANGERINE STREET, PICK AND DROP TURN LEFT INTO MADRONA DRIVE, PICK AND DROP LEFT INTO COTTONWOOD DRIVE, PICK AND DROP TURN RIGHT INTO CEDAR STREET, PICK UP AND DROP, TURN RIGHT INTO TASMAN STREET, PICK AND DROP, TURN LEFT INTO COTTONWOOD DRIVE PICK AND DROP, TURN RIGHT INTO INANDA ROAD PICK AND DROP, TURN RIGHT INTO TERKANCE DRIVE, PICK AND DROP ACROSS INANDA ROAD(PICK AND DROP) INTO NEGANWAYE ROAD (PICK AND DROP) TURN LEFT INTO OCEAN OYSTER ROAD (PICK AND DROP) TURN AROUND THE OCEAN OYSTER ROAD (PICK AND DROP) TURN LEFT INTO OCEANWAYE (PICK AND DROP) TURN LEFT INTO SUNLARK DRIVE (PICK AND DROP) TURN RIGHT INTO OKLANDS DRIVE (PICK AND DROP) LEFT INTO INANDA ROAD (PICK AND DROP) TURN AROUND THE OCEAN OYSTER ROAD (PICK AND DROP) TURN LEFT INTO OCEANWAYE (PICK AND DROP) TURN LEFT INTO SUNLARK DRIVE (PICK AND DROP) TURN RIGHT INTO OKLANDS DRIVE (PICK AND DROP) TURN LEFT INTO INANDA ROAD (PICK AND DROP) TURN AROUND THE OCEAN OYSTER ROAD (PICK AND DROP) TURN LEFT INTO INTO INANDA ROAD (PICK AND DROP) TURN LEFT INTO SUNLARK DRIVE (PICK AND DROP) TURN RIGHT INTO MOSS STREET TURN XI RANK.			
12.2	2206U22206U300142103 - VERULAM TO MOUNTVIEW TOWNSHIPS VIA GLENHAVEN SCHOOL, MOUNTVIEW SECONDARY & VERULAM INDUSTRIAL SITES AND RETURN. FROM TAXI RANK NO.126 MOSS STREET TURN RIGHT INTO WICK STREET PROCEED STRAIGHT INTO INANDA ROAD (PICK AND DROP) LEFT INTO AMORA DRIVE (PICK AND DROP) TURN LEFT INTO BRIDGEFORD DRIVE (PICK AND DRIVE) TURN AROUND ON BRIDGEFORD DRIVE (PICK AND DROP) TURN AROUND BRIDGEFORD DRIVE (PICK AND DROP) CIRCLE INTO JACARANDA AVENUE (PICK AND DROP) TURN LEFT INTO MOUNTVIEW DRIVE (PICK AND DROP) TURN LEFT INTO JACARANDA AVENUE, ACROSS INTO INANDA ROAD (PICK AND DROP) TURN LEFT INTO MOUNTVIEW DRIVE (PICK AND DROP) TURN RIGHT INTO CANNA PLACE (PICK AND DROP) TURN RIGHT DIANTHUS (PICK AND DROP) TURN RIGHT INTO CANNA PLACE (PICK AND DROP) TURN RIGHT DIANTHUS (PICK AND DROP) TURN RIGHT INTO CANNA PLACE (PICK AND DROP) TURN RIGHT INTO CANNA PLACE (PICK AND DROP) TURN RIGHT INTO CANNA PLACE (PICK AND DROP) TURN RIGHT INTO CANNA PLACE (PICK AND DROP) TURN RIGHT INTO CANNA PLACE (PICK AND DROP) TURN RIGHT INTO GLENHAVEN DRIVE (PICK AND DROP) TURN RIGHT INTO GLENHAVEN DRIVE (PICK AND DROP) TURN RIGHT INTO DIANTHUS ROAD (PICK AND DROP) TURN RIGHT AVENUE (PICK AND DROP) TURN RIGHT INTO BLUEBERRY ROAD (PICK AND DROP) TURN RIGHT INTO TODD STREET (PICK AND DROP) TURN RIGHT INTO ROSEMARY DRIVE (PICK AND DROP) TURN RIGHT INTO FAIRVIEW DRIVE (PICK AND DROP) TURN RIGHT INTO TODD STREET (PICK AND DROP) TURN RIGHT INTO ROSEMARY DRIVE (PICK AND DROP) TURN RIGHT INTO FAIRVIEW DRIVE (PICK AND DROP) TURN RIGHT INTO TODD STREET (PICK AND DROP) TURN LEFT INTO EAGLE ROAD (PICK AND DROP) TURN RIGHT INTO MISSION ROAD (PICK AND DROP) TURN RIGHT INTO COLOMBUS ROAD (PICK AND DROP) TURN EAGLE ROAD (PICK AND DROP) TURN RIGHT INTO MISSION ROAD (PICK AND DROP) TURN RIGHT INTO COLOMBUS ROAD (PICK AND DROP) TURN EAGLE ROAD (PICK AND DROP) TURN RIGHT INTO MISSION ROAD (PICK AND DROP) TURN RIGHT INTO COMBUS STREET ROAK NO. 126.			
12.3	FROM MOSS STE TURN LEFT INTO DROP), TURN LE TURN LEFT INTO AND DROP), TUF	) OAKLANDS DRIVE (PICK AND DROP), TURN LEFT INTO WES FT SPORTWAY (PICK AND DROP), TURN RIGHT INTO OAKDF ) VALLEYVIEW (PICK AND DROP), TURN LEFT INTO REDCLIFI	TBROON NVE (PIC DRIVE BECON	ND DROP) TURN RIGHT INTO TODD STREET (PICK AND DROP), K DRIVE (PICK AND DROP) BECOMING FIRWOOD ROAD (PICK AND K AND DROP), TURN LEFT INTO ORCHID DRIVE (PICK AND DROP), (PICK AND DROP), TURN RIGHT INTO BUFFELSDRAAI ROAD (PICK ING TODD STREET (PICK AND DROP), TURN LEFT INTO IRELAND
12.4	FROM MOSS STE TURN RIGHT INT (PICK AND DROF	O HIMALAYA DRIVE (PICK AND DROP) CROSS THE FOUR WA	ÀD INTO	ND DROP), TURN RIGHT INTO TODD STREET (PICK AND DROP), INZA DRIVE (PICK AND DROP), TURN AROUND ON INCA DRIVE O INFORMAL SETTLEMENTS ON HIMALAYA DRIVE (PICK AND STREET TO RANK NO.126.

		<b>transport</b> Department: Transport Province of KwaZulu-Natal		GAZETTE LGKZNG47-2023-FEB REGION: ALL
1)	Application Nun	nber: APP0151203	2)	Gazette Number: LGKZNG47-2023-FEB
3)	Applicant: ME K ID NO. 54091455 Association: OS		4)	Applicant Address: PO BOX 10233 NEWCASTLE 2940
5)	Existing Licence ID NO. NOT APF	e Holder: NOT APPLICABLE PLICABLE	6)	Existing Licence Holder Address: NOT APPLICABLE
7)	Type of applicat	ion: NEW OPERATING LICENCE	8)	Operating Licence Number: NOTAVAILABLE
9)	Vehicle Type: M	INIBUS	10)	1 X 15 (SEATED) + 0 (STANDING)
11)	Region: AMAJU	BA		
12.1	2100F62100F500	047386 - BOB SHOPPING CENTRE TO NEWCASTLE (TI	ERMINUS STRE	EET TAXI RANK)
	RIGHT OSIZ5 ST	REET, TURN LEFT INTO MR483, TURN RIGHT INTO N1	1 STREET, TUP	TREET, TURN LEFT OSIZ9 STREET, ONTO OSIZ7 STREET, TURN IN LEFT INTO ALBERT WESSELS STREET, RIGHT INTO ALLEN T INTO TERMINUS STREET TAXI RANK NEWCASTLE AND RETURN
12.2	2100F62100F500	047390 - KHUZANI TAXI RANK TO NEWCASTLE (TERM	INUS STREET	TAXI RANK) ALTERNATIVE
	STREET, TURN		JRN LEFT INTO	STREET, TURN LEFT INTO OSIZ5 STREET, TURN RIGHT INTO OSIZ 2 N11 ROAD, TURN RIGHT INTO ALLEN STREET, TURN LEFT INTO IREET TAXI RANK NEWCASTLE AND RETURN.
12.3	2100F62100F500	047414 - DICKS FARM (MR483) TO NEWCASTLE (TERN	/INUS STREET	TAXI RANK)
	INTO HARDING			LS STREET, TURN RIGHT INTO HARDWICK STREET, TURN LEFT RIGHT INTO VOORTREKKER STREET, RIGHT INTO TERMINUS
12.4	2202BS2100F500	0047420 - OSIZWENI TOP RANK P209 TO NEWCASTLE	(TERMINUS ST	REET TAXI RANK)
		II TOP RANK P209, ONTO P296 STREET, TURN LEFT IN INTO VOORTREKKER STREET, RIGHT TO TERMINUS (		T INTO N11 ROAD, RIGHT INTO ALLEN STREET, INTO KIRKLAND IANK NEWCASTLE AND RETURN.

		<b>transport</b> Department: Transport Province of KwaZulu-Natal		GAZETTE LGKZNG47-2023-FEB REGION: ALL
1)	Application Num	<b>1ber:</b> APP0151204	2)	Gazette Number: LGKZNG47-2023-FEB
-,	Applicant: M NY ID NO. 60021704 Association: OS		4)	Applicant Address: PO BOX 16173 ARBOR PARK NEWCASTLE 2940
	Existing Licence ID NO. NOT APP	Beholder: NOT APPLICABLE LICABLE	6)	Existing Licence Holder Address: NOT APPLICABLE
7)	Type of applicat	ion: NEW OPERATING LICENCE	8)	Operating Licence Number: NOTAVAILABLE
9)	Vehicle Type: M	INIBUS	10)	1 X 15 (SEATED) + 0 (STANDING)
11)	Region: AMAJUE	ЗА		
12.1	2100F62100F500	047388 - BOB SHOPPING CENTRE TO NEWCASTLE	(TERMINUS STRE	EET TAXI RANK)
	FROM BOB SHOPPING CENTRE IN OSIZWENI OSIZ 8 STREET, TURN LEFT OC1 STREET, TURN RIGHT OSIZ 5 STREET, TURN LEFT INTO MR483, LEFT INTO N11 ROAD, TURN RIGHT INTO ALLEN STREET, TURN LEFT INTO KIRKLAND STREET, RIGHT INTO VOORTREKKER STREET, RIGHT INTO TERMINUS STREET TAXI RANK NEWCASTLE AND RETURN.			
12.2	2100F62100F500	047390 - KHUZANI TAXI RANK TO NEWCASTLE (TEF	MINUS STREET	TAXI RANK) ALTERNATIVE
	FROM KHUZANI TAXI RANK IN OSIZWENI OSIZ 7 STREET, TURN RIGHT INTO OSIZ 8 STREET, TURN LEFT INTO OSIZ5 STREET, TURN RIGHT INTO OSIZ 2 STREET, TURN LEFT INTO MA483, TURN LEFT INTO N11 ROAD, TURN RIGHT INTO ALLEN STREET, TURN LEFT INTO KIRKLAND STREET, RIGHT INTO VOORTREKKER STREET, RIGHT INTO TERMINUS STREET TAXI RANK NEWCASTLE AND RETURN.			
12.3	2100F62100F500047414 - DICKS FARM (MR483) TO NEWCASTLE (TERMINUS STREET TAXI RANK)			TAXI RANK)
	FROM DICKS FARM IN OSIZWENI ALONG MR483, TURN RIGHT INTO ALBERT WESSELS STREET, TURN RIGHT INTO HARDWICK STREET, TURN LEFT INTO HARDING STREET, RIGHT INTO ALLEN STREET, LEFT INTO KIRKLAND STREET, RIGHT INTO VOORTREKKER STREET, RIGHT INTO TERMINUS STREET TAXI RANK NEWCASTLE AND RETURN			
12.4	2202BS2100F500	047420 - OSIZWENI TOP RANK P209 TO NEWCASTL	E (TERMINUS ST	REET TAXI RANK)
	FROM OSIZWENI TOP RANK P209, ONTO P296 STREET, TURN LEFT INTO MR483, LEFT INTO N11 ROAD, RIGHT INTO ALLEN STREET, INTO KIRKLAN STREET, RIGHT INTO VOORTREKKER STREET, RIGHT TO TERMINUS STREET TAXI RANK NEWCASTLE AND RETURN.			

		transport Department: Transport Province of KwaZulu-Natal		GAZETTE LGKZNG47-2023-FEB REGION: ALL
1)	Application Num	ber: APP0151217	2)	Gazette Number: LGKZNG47-2023-FEB
3)	Applicant: MW G ID NO. 69010609 Association: KLI		4)	Applicant Address: P.O BOX 664 LADYSMITH 3370
5)	Existing Licence ID NO. NOT APP	Holder: NOT APPLICABLE LICABLE	6)	Existing Licence Holder Address: NOT APPLICABLE
7)	Type of applicati	on: NEW OPERATING LICENCE	8)	Operating Licence Number: NOTAVAILABLE
9)	Vehicle Type: MI	NIBUS	10)	1 X 15 (SEATED) + 0 (STANDING)
11)	Region: UTHUKE	ELA		
12.1	A INBOUND: FROM EZAKHENI TAXI RANK AT SHAKA STREET, ALONG SHAKA STREET TURN INTO P325 LOAD AND OFFLOAD, ALONG P325 TURN LEFT INTO HELPMEKAAR ROAD LOAD AND OFFLOAD INTO DANSKRAAL LOAD AND OFFLOAD, ALONG HELPMEKAAR ROAD TURN LEFT INTO NEWCASTLE ROAD, TURN LEFT INTO THOMPSON ROAD INTO LILING ROAD LOAD AND OFFLOAD ALONG HLING ROAD TURN RIGHT INTO ALFRED STREET TURN LEFT INTO CRAWSHAW ROAD INTO LYEEL STREET, TURNRIGHT INTO LYELL STREET TAXI RANK.OR PROCEED ALONG ALFRED STREET, TURN LEFT INTO MURCHISON STREET OFFLOAD ALONG MURCHISON TURN LEFT INTO KING STREET TURN LEFT INTO LYELL STREET AND TURN RIGHT INTO LYELL STREET AND TURN RIGHT INTO LYELL STREET AND TURN RIGHT INTO LYELL STREET TAXI RANK. B. OUTBOUND: FROM LYELL STREET TAXI RANK TURN LEFT INTO QUEEN STREET, TURN RIGHT INTO LYELL STREET ALONG LYEEL STREET INTO CRASHSHAW ROAD ALONG CRAWSHAW ROAD INTO NEWCASTLE ROAD ALONG NEWCASTLE ROAD TURN RIGHT INTO HELPMEKAAR ROAD ALONG HELPMEKAAR ROAD TURN RIGHT INTO P323 ROAD ALONG P325 ROAD TURN RIGHT INTO SHAKA STREET IN EZAKHENI TAXI RANK ROUTE TWO A. INBOUND : FROM EZAKHENI D SECTION BUS TERMINUS STIMELA ROAD ALONG STIMELA ROAD TURN LEFT INTO P333 TURN LEFT INTO EZAKHENI INDUSTRIAL AREA(PIETERS).			
	B. OUTBOUND:U	SE THE SAME ROUTE AS PER FORWARD ROUTE.		

This gazette is also available free online at www.gpwonline.co.za

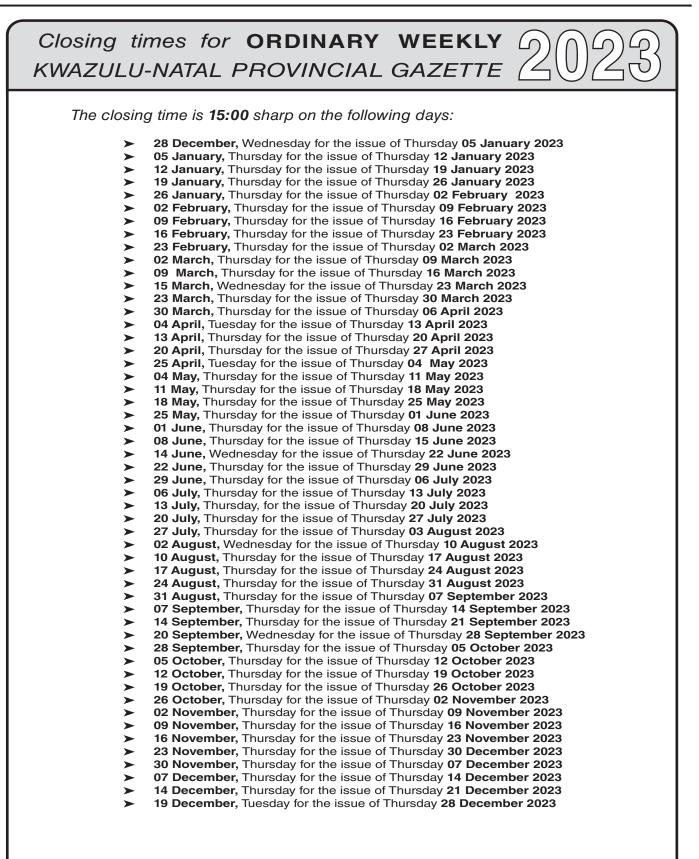
		<b>transport</b> Department: Transport Province of KwaZulu-Natal		GAZETTE LGKZNG47-2023-FEB REGION: ALL
1)	Application Nun	nber: APP0151219	2)	Gazette Number: LGKZNG47-2023-FEB
3)	Applicant: NF M ID NO. 84090906 Association: KL		4)	Applicant Address: P.O BOX 4711 EZAKHENI 3381
5)	Existing Licence ID NO. NOT APP	e Holder: NOT APPLICABLE PLICABLE	6)	Existing Licence Holder Address: NOT APPLICABLE
7)	Type of applicat	tion: NEW OPERATING LICENCE	8)	Operating Licence Number: NOTAVAILABLE
9)	Vehicle Type: M	INIBUS	10)	1 X 15 (SEATED) + 0 (STANDING)
11)	Region: UTHUK	ELA		
12.1	2202DH2100BF00051106 - EZAKHENI TO LADYSMITH/EMNAMBITHI INBOUND. FROM APPROVED TAXI RANK AT SECTION E SUPERMARKET, CHIEF LUTHULI STREET TURN RIGHT INTO MOSES MABIDA STREET, TURN LEFT INTO P333 ROAD, TURN RIGHT INTO PIETERS ROAD, TURN LEFT TO HELPMEKAAR ROAD, DANSKRAAL LOAD AND OFFLOAD, PROCEED TO HELPMEKAAR ROAD, TURN LEFT INTO NEWCASTLE ROAD AND TURN LEFT INTO THOMPSON ROAD, ILLING ROAD LOAD AND OFFLOAD, TURN RIGHT INTO ALFRED STREET, TURN LEFT INTO CRAWSHAW ROAD INTO LYELL STREET TURN LEFT INTO LYELL STREET, ALTERNATIVELY, PROCEED ALONG ALFRED STREET TURN LEFT INTO MIRCHISON STREET OFF LOAD ALONG MURCHISON AND TURN LEFT INTO KING STEED AND LEFT INTO LYELL STREET AND TURN RIGHT INTO LYELL STREET TAXI RANK. OUTBOUND. FROM ILLING ROAD TAXI RANK, TURN RIGHT INTO ALFRED STREET, TURN RIGHT INTO NEWCASTLE ROAD N11, TURN LEFT INTO DRIEFONTEIN ROAD, TURN LEFT INTO D287 ROAD ALONG D287 OFFLOAD AND LOAD, TURN LEFT OR RIGHT INTO ESIDAKENI BURFORD TAXI RANK.			
	NB: LOAD AND C	OFFLOAD AT APPROVED AREAS ONLY.		
12.2	INBOUND. FROM SECTION MADIBA, TURN F OR	FROM SECTION E SUPERMARKET, CHIEF LUTHULI STREET TURN LEFT INTO MOSES MABIDA STREET ALONG MOSES MABIDA STREET, ALONG MOSES MADIBA, TURN RIGHT INTO RHOLIHLANHLA ROAD, ALONG RHOLIHLANHLA INTO PIETERS INDUSTRIAL AREA.		

		<b>transport</b> Department: Transport Province of KwaZulu-Natal		GAZETTE LGKZNG47-2023-FEB REGION: ALL	
1)	Application Nun	nber: APP0151220	2)	Gazette Number: LGKZNG47-2023-FEB	
3)	Applicant: B DIF ID NO. 60083152 Association: DC		4)	Applicant Address: HOUSE NO 1358 ETETE STANGER 4450	
5)	Existing Licence ID NO. NOT APF	e Holder: NOT APPLICABLE PLICABLE	6)	Existing Licence Holder Address: NOT APPLICABLE	
7)	Type of applicat	ion: NEW OPERATING LICENCE	8)	Operating Licence Number: LGKZN0903000117	
9)	Vehicle Type: M	IDIBUS	10)	1 X 17-35 (SEATED) + 0 (STANDING)	
11)	Region: ILEMBE				
12.1	2.1 2100JU2206LS10047557 - SHAKASKRAAL - TONGAAT BALLITO VIA SHAKASKRAAL TO TONGAAT FROM BALLITO BUSINESS PARK TAXI RANK (PICK UP PASSENGERS) JOIN R102 SHAKASKRAAL (PICKING UP AND DROPPING OFF) UMHLALI,SHAKAHEAD,COMPENSATION AND FRASERS AND DROPPING OFF IN TOWN CENTRE AT TONGAAT TAXI RANK AND RETURN ALONG SAME ROUTE TO FRASERS,SHAKASHEAD,COMPENSATION, UMHLALI, SHAKASKRAAL AND FINALLY TO BALLITO BUSINESS PARK TAXI RANK.				
12.2	2206LS2206LS00047558 - BALLITO TO TONGAAT FROM BALLITO BUSINESS PARK, NORTH ALONG N2,MR474,SHEFFIELD DRIVE, OCEAN DRIVE, DOLPHIN CRESCENT, COMPENSATION BEACH ROAD, BALLITO DRIVE,M4 SOUTH, ZIMBALI(PICK AND DROP) AND FINALLY ALONG WATSON HIGHWAY TO TONGAAT TOWN CENTRE FOR DROP OFF AND RETURN ALONG THE SAME ROUTE.				
12.3	2206LS2206LS00047563 - BALLITO TO EMPANGENI FROM BALLITO BUSINESS PARK TAXI RANK, M4 NORTH, DIRECT TO TAWA ROAD, R34, TO "A" TAXI RANK DROPPING OFF ONLY AND RETURN EMPTY TO BALLITO BUSINESS PARK.				
12.4	2206LS2206LS00	0047564 - BALLITO TO DRIEFONTEIN			
	FROM BALLITO BUSINESS PARK TAXI RANK, PICK UP,SHAKASKRAAL TAXI RANK TO DRIEFONTEIN (DROP OFF AND PICK UP) AND RETURN ALONG SAME ROUTE TO BALLITO BUSINESS PARK TAXI RANK.				
12.5	2206LS2206LS00047565 - BALLITO TO GLENDALE FROM BALLITO BUSINESS PARK,PICKING UP AND DROPPING OFF ALONG N2, SHAKASHEAD, UMHLALI, BHIDAKHONA PRIMARY, GLENDALE SAPS AND RETURN ALONG SAME ROUTE TO BALLITO BUSINESS PARK PICKING UP & DROPPING OFF ALONG THE ROAD.				
12.6	2206LS22027Q10047560 - BALLITO TO STANGER FROM BALLITO BUSINESS PARK TAXI RANK (PICK & DROP), ZIMBALI ENTRANCE, BALIITO DRIVE, COMPENSATION BEACH ROAD, DOLPHIN CRESCENT, OCEAN DRIVE, SHEFFIELD DRIVE, MR474,N2 TO SHAKA'S HEAD, R102, UMHLALI VILLAGE, R102 TO SHAKA KRAAL, NKOBONGO TOWNSHIP, GLENDALE, R102 TO ETETE TOWNSHIP, SHAVIN'S TRANING STORE, R102 TO STANGER TOWN CENTRE AND RETURN ALONG SAME ROUTE TO BALLITO BUSINESS PARK TAXI RANK.				
12.7	2206LS2206LS00047561 - BALLITO TO DURBAN FROM BALLITO BUSINESS PARK TAXI RANK,PICK UP,ALONG M4 SOUTH,ZIMBALI (PICK UP) TO DURBAN CITY CENTRE PICK UP AND RETURN ALONG SAME ROUTE TO BALLITO BUSINESS PARK.				

		<b>transport</b> Department: Transport Province of KwaZulu-Natal		GAZETTE LGKZNG47-2023-FEB REGION: ALL
1)	Application Nun	nber: APP0151221	2)	Gazette Number: LGKZNG47-2023-FEB
3)	Applicant: B DIF ID NO. 60083152 Association: DC		4)	Applicant Address: HOUSE NO 1358 ETETE STANGER 4450
5)	Existing Licence ID NO. NOT APP	e Holder: NOT APPLICABLE LICABLE	6)	Existing Licence Holder Address: NOT APPLICABLE
7)	Type of applicat	ion: NEW OPERATING LICENCE	8)	Operating Licence Number: LGKZN0903000002
9)	Vehicle Type: M	INIBUS TAXI	10)	1 X 9-16 (SEATED) + 0 (STANDING)
11)	Region: ILEMBE			
12.1	2206LS2206LS00047558 - BALLITO TO TONGAAT FROM BALLITO BUSINESS PARK, NORTH ALONG N2, MR474, SHEFFIELD DRIVE, OCEAN DRIVE, DOLPHIN CRESCENT, COMPENSATION BEACH ROAD, BALLITO DRIVE, M4 SOUTH, ZIMBALI(PICK AND DROP) AND FINALLY ALONG WATSON HIGHWAY TO TONGAAT TOWN CENTRE FOR DROP OFF AND RETURN ALONG THE SAME ROUTE.			
12.2	2206LS22027Q10047560 - BALLITO TO STANGER FROM BALLITO BUSINESS PARK TAXI RANK (PICK & DROP), ZIMBALI ENTRANCE, BALIITO DRIVE, COMPENSATION BEACH ROAD, DOLPHIN CRESCENT, OCEAN DRIVE, SHEFFIELD DRIVE,MR474,N2 TO SHAKA'S HEAD,R102,UMHLALI VILLAGE,R102 TO SHAKA KRAAL, NKOBONGO TOWNSHIP,GLENDALE,R102 TO ETETE TOWNSHIP, SHAVIN'S TRANING STORE, R102 TO STANGER TOWN CENTRE AND RETURN ALONG SAME ROUTE TO BALLITO BUSINESS PARK TAXI RANK.			
12.3	FROM BALLITO	0047561 - BALLITO TO DURBAN BUSINESS PARK TAXI RANK,PICK UP,ALONG M4 SOUT ) BALLITO BUSINESS PARK.	H,ZIMBALI (PI	CK UP) TO DURBAN CITY CENTRE PICK UP AND RETURN ALONG

		transport		GAZETTE		
5		Department: Transport		LGKZNG47-2023-FEB		
~		Province of KwaZulu-Natal		REGION: ALL		
1)	Application Nun	nber: APP0151233	2)	Gazette Number: LGKZNG47-2023-FEB		
3)	Applicant: FT KI ID NO. 47100352 Association: MF	HOMO 237080 PUMALANGA AND DISTRICT TAXI ASSOCIATION	4)	Applicant Address: PO BOX 430 HAMMARSDALE KAKHANYILE STORE KWA-ZULU NATAL 3700		
5)	Existing Licence ID NO. NOT APP	e Holder: NOT APPLICABLE PLICABLE	6)	Existing Licence Holder Address: NOT APPLICABLE		
7)	Type of applicat	ion: NEW OPERATING LICENCE	8)	Operating Licence Number: LGKZN1503001529		
9)	Vehicle Type: M	INIBUS	10)	1 X 15 (SEATED) + 0 (STANDING)		
11)	Region: DURBA	N WEST				
12.1	22065P22065Q00	0052034 - MPUMALANGA TAXI RANK TO CATO RIDGE AND A	BBATOIF	R.		
		ANGA TAXI RANK – MEYIWA MAIN ROAD, TURN LEFT 2011 S 423 / EDDY HAGAN, DRIVE INTO CATO RIDGE ABBATTOIR TA		TURN RIGHT 74095 STREET, TURN LEFT P385 BECOMING R103/P1- CAND RETURN BACK ON THE SAME ROUTE.		
12.2	22065P22065F10	0052033 - MPUMALANGA – CAMPERDOWN.				
	INBOUND: FROM MPUMALANGA. ROUTE: P385, N3, P418, CHURCH STREET, VR PLANK SQUARE TO CAMPERDOWN TAXI RANK – ADJACENT TO CAMPERDOWN STATION (KPC 0021).					
		OUTBOUND: FROM CAMPERDOWN TAXI RANK – ADJACENT TO CAMPERDOWN STATION (KPC0021) ROUTE: VR PLANK SQUARE, SHEPSTONE, BISHOP, P418, N3, P385 TO MPUMALANGA.				
12.3	22065P22065P00	0052035 - MPUMALANGA TAXI RANK TO UMLAAS ROAD.				
	P385, TURN LEF			URN LEFT 2011 STREET, TURN RIGHT 74095 STREET, TURN LEFT		
	MEYIWA MAIN R	IOAD.		DE OFF-RAMP – JOIN R103, TURN RIGHT GEORGEDALE ROAD,		
12.4		RDOWN, CATO RIDGE, GEORGEDALE DESTINATION MPUM/ 2052040 - MPUMALANGA TAXI RANK TO MATATIELE.	ALANGA	TOWNSHIP (ALL SECTIONS INCLUDING EMALANGENI).		
	INBOUND: FROM PIETERMARITZE ROUTE: RICHMO	INBOUND: FROM MPUMALANGA TAXI RANK, TURN RIGHT TO MEYIWA ROAD, TURN LEFT TO GEORGEDALE ROAD, JOIN R103, N3 TO PIETERMARITZBURG, AND TURN OFF TO R56 UMLAAS ROAD. ROUTE: RICHMOND, IXOPO, UMZIMKHULU, KOSTAD TO OFFLOAD MATATIELE, MARKET STREET, STATION ROAD, INTO MATATIELE TAXI RANK.				
	OUTBOUND: FROM MATATIELE TAXI RANK, STATION ROAD, MARKET ROAD, 56 TO UMLAAS ROAD ROUTE: UMLAAS ROAD, CAMPERDOWN, CATO RIDGE GEORGEDALE TO MPUMALANGA TOWNSHIP AND EMALANGENI.					
12.5	22065K2206R400	22065K2206R400052047 - MPUMALANGA TO WESTMEAD.				
	PASS MARIANHI	ILL TOLL PLAZA, LEFT RICHMOND ROAD, LEFT WESTMEAD I	ROAD, LI	, TURN RIGHT 74095 STREET, TURN RIGHT P385, TURN RIGHT N3, EFT ALEXANDER ROAD, RIGHT TRAFFORD ROAD, LEFT RICHMOND AND RETURN BACK ON THE SAME ROUTE TO ALL UNITS WITHIN		
12.6	22065K2206LS00	0052048 - MPUMALANGA TAXI RANK TO DURBAN.				
	PASS MARRIAN	FROM MPUMALANGA TAXI RANK ON MEYIWA MAIN ROAD, TURN LEFT 2011 STREET, TURN RIGHT 74095 STREET, TURN RIGHT P385, TURN RIGHT N3, PASS MARRIANHILL TOLL PLAZA, OR N3, LEFT M13, LEFT OLD MAIN ROAD PINETOWN, RIGHT STAPLETON ROAD, LEFT M13, LEFT N3, TURN LEFT INTO BEREA ROAD NORTH, RIGHT INTO BEREA ROAD, INTO WEST STREET, LEFT TURN RUSSELL STREET AND RANK AT THE INTERSECTION OF RUSSELL STREET AND PINE STREET.				
	ALTERNATIVE R	ALTERNATIVE ROUTE.				
	TURN SMITH ST		ANK AS /	GHT INTO GREY STREET, BECOMING BROAD STREET, RIGHT ABOVE, RETURN TRIP – FROM RANK AT THE INTERSECTION OF E ROUTE AS THE FORWARD TRIP.		

		<b>transport</b> Department: Transport Province of KwaZulu-Natal	GAZETTE LGKZNG47-2023-FEB REGION: ALL	
12.7	22065P22068T10	0052032 - MPUMALANGA - PIETERMARITZBURG (VIA CHURCH STREET).		
		/I MPUMALANGA, P385, N3, N3/P338 (UMLAAS ROAD) INTERCHANGE, N3, MARKET ROAE IKWANA (EAST), BOOM STREET TO BOOM / RETIEF TAXI TERMINAL (KPC0013).	DINTERCHANGE, N3, BHAMBATHA (GREYTOWN),	
		OM BOOM / TAXI TERMINAL (KPC0013), BOOM STREET, MASUKWANA STREET (EAST), E HANGE, N3, P385.	CHO ROAD, ORTHMANN, N3, N3/P338 (UMLAAS	
	ALTERNATIVE -	INBOUND		
	(A) P385, N3, P418, CHURCH STREET, VR PLANK SQUARE (CAMPERDOWN TAXI RANK KPX0021, VR PLANK SQUARE, SHEPSTONE, BISHOP, P418, N3 / P338 (UMLAAS ROAD) INTERCHANGE, N3, MARKET ROAD INTERCHANGE, N3, BHAMBATHA (GREYTOWN), CHURCH STREET, MASUKWANA (EAST), BOOM.			
	(B) P385, N3, P418, CHURCH STREET, VR PLANK SQUARE (CAMPERDOWN TAXI RANK KPX 0021), VR PLANK SQUARE, SHEPSTONE, BISHOP, P418, N2 P338 (UMLAAS ROAD), INTERCHANGE, N3, MARKET ROAD INTERCHANGE, N3, ARMITAGE, CHATTERTON, BOSHOFF, BOOM STREET, RETIEF STREET PIETERMARITZ STREET, PINE STREET, BOOM STREET.			
	ALTERNATIVE -	OUTBOUND,		
		ET, MASUKWANA (EAST), ECHO, ORTHMANN, N3, N3 / P338 (UMLAAS ROAD) INTERCHAI STONE, BISHOP, P418, N3, P385.	NGE, P418, CHURCH STREET, VR PLANK	
		FROAD, OFF-RAMP TO MARKET ROAD, ON-RAMP, ONLY OFFLOADING OF PASSENGERS	S IS PERMITTED. THE LOADING OF	
12.8	22065P22065P00	0052043 - MPUMALANGA TO HAMMERSDALE		
	TURN KELY RÓA	MPUMALANGA TAXI RANK ON MEYIWA MAIN ROAD, TURN LEFT 2011 STREET, TURN R AD, TURN LEFT ANDERSON ROAD ELANGENI INDUSTRIES AND RETURN BACK ON THE INCLUDING EMALANGENI)		
12.9	22065P2206RK0	0052046 - MPUMALANGA TAXI RANK TO PINETOWN.		
	N3, LEFT M13, P	ALANGA TAXI RANK ON MEYIWA MAIN ROAD, TURN LEFT 2011 STREET, TURN RIGHT 74 ASS EVERTON, MAYTIME STORES, KLOOF, LEFT TURN OLD MAIN ROAD, RIGHT ANDER L STREET BUS RANK AND RETURN BACK ON THE SAME ROUTE TO ALL UNITS WITHIN I	SON ROAD, LEFT TURN STANFIELD LANE,	



Printed by and obtainable from the Government Printer, Bosman Street, Private Bag X85, Pretoria, 0001. Contact Centre Tel: 012-748 6200. eMail: info.egazette@gpw.gov.za Publications: Tel: (012) 748 6053, 748 6061, 748 6065