

KwaZulu-Natal Province KwaZulu-Natal Provinsie

ISIFUNDAZWE SAKWAZULU-NATALI

# Provincial Gazette • Provinsiale Koerant • Igazethi Yesifundazwe


(Registered at the post office as a newspaper) • (As 'n nuusblad by die poskantoor geregistreer) (Irejistiwee njengephephandaba eposihhovisi)

Vol: 17

PIETERMARITZBURG 30 MARCH 2023 30 MAART 2023

No: 2524

PART 1 OF 2



a

# **IMPORTANT NOTICE:**

The Government Printing Works will not be held responsible for any errors that might occur due to the submission of incomplete / incorrect / illegible copy.

NO FUTURE QUERIES WILL BE HANDLED IN CONNECTION WITH THE ABOVE.

### Contents

| No. | G   | azette<br>No. | Page<br>No. |
|-----|---|---------------|-------------|
|     | <b>GENERAL NOTICES • ALGEMENE KENNISGEWINGS</b>   |               |             |
| 59  | KwaZulu-Natal Amafa and Research Institute Act, Act No. 5 of 2018: Notice of intention to list as a Provincia Landmark in terms of Section 45 (2) and as the Heritage Landmark in terms of Section 44 (2) of the Act: |               |             |
|     | Ladysmith Black Mambazo House   | 2524          | 3           |
| 60  | KwaZulu-Natal Amafa and Research Institute Act, Act No. 5 of 2018: Notice of intention to list as a Heritage Landmark in terms of Section 44 (2) of the Act: The Gravesite of Ndongeni ka Xoki Zulu                   | 2524          | 6           |
| 61  | KwaZulu-Natal Amafa and Research Institute Act, Act No. 5 of 2018: Notice of intention to list as a Heritage Landmark in terms of Section 44 (2) of the Act: The Gravesite of Phikamani Kasitheku Kampande Zulu       | 2524          | 8           |
|     | <b>PROVINCIAL NOTICES • PROVINSIALE KENNISGEWINGS</b>   |               |             |
| 450 | Road Carrier Permits: KwaZulu-Natal   | 2524          | 11          |

### GENERAL NOTICES • ALGEMENE KENNISGEWINGS

#### **GENERAL NOTICE 59 OF 2023**

NOTICE OF INTENTION TO LIST AS A PROVINCIAL LANDMARK in terms of Section 45(2) and as HERITAGE LANDMARK in terms of Section 44(2) of the KwaZulu-Natal Amafa and Research Institute Act, Act No. 5 of 2018;

KINDLY TAKE NOTICE that the Council of the KwaZulu-Natal Amafa and Research Institute hereby gives notice in terms of Section 45(2) of the KwaZulu-Natal Amafa and Research Institute Act, Act No. 5 of 2018, of its intention to confer Provincial Landmark Status upon:

The property known as

#### 1. LADYSMITH BLACK MAMBAZO HOUSE SITUATED AT 39 38<sup>TH</sup> AVENUE, FANNIN, CLERMONT, KWAZULU-NATAL.

The property:-

- a) Is situated in the administrative district of eThekwini and it comprises erf 3346 Clermont, in the extent one thousand and sixteen square meters (1016m2);
- b) has the following rights: NIL.
- c) is currently being used as a residence.
- d) Consists of the following improvements and or structures: main dwelling.
- e) has GPS co-ordinates: -29.793666, 30.915015.
- f) is owned by Lucas Sibongiseni Shabalala.

AND TAKE FURTHER NOTICE that the Council of the KwaZulu-Natal Amafa and Research Institute hereby gives notice in terms of Section 44(2) of the KwaZulu-Natal Amafa and Research Institute Act, Act No. 5 of 2018, of its intention to confer Heritage Landmark Status upon:

#### 2. THE GRAVE SITE OF PROFESSOR JOSEPH SHABALALA SITUATED AT LADYSMITH MAIN CEMETERY, CEMETERY STREET, LADYSMITH, KWAZULU-NATAL

The grave site:-

- a) Is situated in the administrative district of Uthukela;
- b) has the following rights: NIL.
- c) is currently being used as a cemetery.
- d) Consists of the following improvements and or structures: gravestones.
- e) has GPS co-ordinates: -28.55878, 29.79472.
- f) is owned by the Alfred Duma Local Municipality.

#### SIGNIFICANCE OF SITE

This is a serial nomination of the two sites that are linked to the life and times of Professor Bhekisizwe Joseph Shabalala.

The Ladysmith Black Mambazo House and the Joseph Shabalala gravesite highlight two major dimensions that demonstrate how Joseph Shabalala meandered through social and political conditions of South Africa during the late 20th century, in urban spaces.

While the Ladysmith Black Mambazo House's location in Clermont provides an intriguing demonstration of urban management of African lives in Durban. Clermont itself developed as a freehold space where Africans could purchase properties. However, later in the 1970s, the City of Durban took over its management and used it to build houses for Africans who were temporarily living in the city landscape to serve the needs of the capital labour system. The Ladysmith Black Mambazo House was acquired by Joseph Shabalala in the early 1980s as a safe space for him, his family and for the Ladysmith Black Mambazo group to compose and

practice musical performances and recordings. While not all members of the group lived in the house, it was the house that became a centre of interaction of the Ladysmith Black Mambazo.

Shabalala's life was characterised by extraordinary talent and dedication to the values of peace. When he passed on 11 February 2020, his funeral was declared a special funeral and his gravesite has been rehabilitated by the provincial government. The gravesite is a shrine that reminds us about nationhood and how indigenous music can be used as a tool to place South Africa on the global map. Professor Shabalala was a remarkable musician who richly deserves to be celebrated. His legacy needs to be preserved for future generations. When South Africa was undertaking a landmark of democratic transition, Professor Shabalala's music comforted and the kept people of South Africa, including the first democratically elected president Dr Nelson Mandela, going.

Ladysmith Black Mambazo, an Isicathamiya acapella group have, by their unique and powerful African rhythms, and harmonies of local traditional music, which combines (isicathamiya and mbube), been remarkable for decades. Ladysmith Black Mambazo started out singing traditional songs in Zulu but under Shabalala's direction, they created a distinctive and often thrilling harmony style that became massively popular in South Africa in the 1970s and then became a global phenomenon in the 1980s, after they collaborated with Paul Simon on his Graceland project. They have put the area of Ladysmith; KwaZulu-Natal; and the whole of South Africa on the world map.

The Ladysmith Black Mambazo House and the township of Clermont has become the home ground to the many of the groups' hit songs and the numerous Grammy award-winning albums. The Ladysmith Black Mambazo House has been the host to the group's preparation for all their local tournaments, provincial competitions, countrywide tours, and even global performances. The house represents Ladysmith Black Mambazo's commitment, endurance and most importantly, transition, from being just an intimate group of young male choral musicians, mostly from Ladysmith, to being one of the most prominent groups of the distinctive music genre known as Isicathamiya.

The significance of cultural heritage resources like Professor Shabalala's gravesite and the Ladysmith Black Mambazo House can be used to promote social significance and value conditions and influence both management policies and political decisions about specific heritage resources/sites. A heritage declaration of the sites implies acknowledgement of the outstanding significance of the sites, that illuminates authenticity, social significance and pricelessness in cultural heritage.

Shabalala's group had been an inspiration, that even Dr Nelson Mandela publicly declared this group as "South Africa's cultural ambassadors ". The people of South Africa respected Shabalala for his lifelong contribution to the country.

The gravesite of Joseph Shabalala and the Ladysmith Black Mambazo House have a strong association with the life and work of Joseph Shabalala. The house that the potential to yield information that will contribute to an understanding of South Africa's cultural heritage. It is for this reason that the sites, together with the social history associated with them deserves special protection.

Any interested or affected person/party is invited to make written representations or submissions regarding the intended listing of the site, within 30 days of the publication of this notice, to:

Enquiries: The Legal Officer KwaZulu-Natal Amafa and Research Institute 195 Langalibelele Street Pietermaritzburg 3201.

Telephone: (033) 394 6543 E-mail: cheryl.moodley@amafainstitute.org.za

Attention is drawn specifically to the provisions of Subsections 44 (1) and 44 (2) of the KwaZulu-Natal Amafa and Research Institute Act, Act No 5 of 2018, which provides:-

(1) No person may damage, alter, redecorate, remove from its original position, subdivide or amend any plan –

(a) of a Heritage Landmark site; or

(b) of a site in respect of which a notice referred to in subsection (3) has been published, without the prior written approval of the Institute having been obtained on written application to the Institute.

(2) The Institute may –

(a) subject to the provisions of subsections (3), (4) and (5); and (b) after due consideration of all written representations and submissions, confer the special protection of Heritage Landmark status on sites which, in the opinion of the Institute, constitute important elements of the heritage of the Province, but which are not owned by the Provincial Government or a local authority, whereupon the Institute must –

(i) in terms of section 43(1), list the site in Schedule 2; and

(ii) list the site in the Register of Heritage Sites referred to in section 48.

Attention is further drawn to the provisions of Subsections 45 (1) and 45 (2) of the KwaZulu-Natal Amafa and Research Institute Act, Act No 5 of 2018, which provides:-

(1) No person may damage, alter, redecorate, remove from its original position, subdivide or amend any plan –

(a) of a Provincial Landmark site; or

(b) of a site in respect of which a notice referred to in subsection (3) has been published, without the prior written approval of the Institute having been obtained on written application to the Institute.

(2) The Institute may –

(a) subject to the provisions of subsections (3), (4) and (5); and (b) after due consideration of all written representations and submissions, confer the special protection of Provincial Landmark status on sites owned by the Provincial Government or a local authority, which, in the opinion of the Institute, constitute important elements of the heritage of the Province, whereupon the Institute must –

(i) in terms of section 43(1), list the site in Schedule 2; and

(ii) list the site in the Register of Heritage Sites referred to in section 48.

Given under my hand at Pietermaritzburg on this 1st day of March, Two Thousand and Twenty-Three.

**Dr Mxolisi Dlamuka** On behalf of the Council of the KwaZulu-Natal Amafa and Research Institute and in my capacity as Head of Secretariat and Administration, duly authorised

#### **GENERAL NOTICE 60 OF 2023**

NOTICE OF INTENTION TO LIST AS A HERITAGE LANDMARK in terms of Section 44(2) of the KwaZulu-Natal Amafa and Research Institute Act, Act No. 5 of 2018;

KINDLY TAKE NOTICE that the Council of the KwaZulu-Natal Amafa and Research Institute hereby gives notice in terms of Section 44(2) of the KwaZulu-Natal Amafa and Research Institute Act, Act No. 5 of 2018, of its intention to confer Heritage Landmark Status upon:

The property known as

#### THE GRAVESITE OF NDONGENI ka XOKI ZULU

#### (And an area within a 25m radius of the gravesite)

AND take further notice that the property:-

- (1) Is situated in the ULUNDI LOCAL MUNICIPALITY at Portion 8 of reserve 15840/GU,
- (2) has the following rights: NIL.
- (3) Used as a gravesite and heritage site.
- (4) Consists of the following improvements and or structures: None
- (5) has GPS co-ordinates: -28.227815, 31.393469.
- (6) is owned by the Ingonyama Trust Board.

The Council intends to protect the Gravesite (having GPS co-ordinates: (-28.227815, 31.393469) and an area within a 25-meter radius of the gravesite.

#### SIGNIFICANCE OF SITE

The narrative of South African history has depicted Ndongeni ka Xoki as an obscure, peripheral personal whose origin was never clearly outlined. Ndongeni entered the annals of history as a sideliner who rode a horse with Dick King on a mission to Grahamstown in 1842, to report that the English had been besieged by the Voortrekkers. During the commemoration of the historical contribution of Dick King, there were plans to depict Ndongeni prominently. This was rejected by the memorial committee and Ndongeni's role was obfuscated. Recent research has unearthed the history of Ndongeni, his role in the Zulu kingdom from the Shakan times until his death in 1948. Ndongeni is among the few persons who witnessed the Zulu kingdom, served under more than six Zulu kings and in each instance, he would play a significant role, either in the warfares, or in nurturing the emerging king. He chose to remain obscure and moved from one place to another. While Ndongeni was among those who saved King Mpande from being killed by Dingane, he was also among the royal regiments who fought in the Battle of Isandlwana. He was also instrumental in the formation of Inkatha in the earlier parts of the twentieth century and would later play a role in the raising funds for the construction of the King Shaka memorial.

Ndongeni is among the few Zulu royals who served different kings and connected different empires. The formal protection of Ndongeni's grave the acknowledges his role in the epic journey of 1842, and also enables the people of KwaZulu-Natal to understand the wider contribution he played in South African history for over a century.

The gravesite of Ndongeni has a strong association with the life and work of Ndongeni contributes to an understanding of South Africa's cultural heritage. It is for this reason that the site, together with the social history associated with it deserves special protection.

Any interested or affected person/party is invited to make written representations or submissions regarding the intended listing of the site, within 30 days of the publication of this notice, to:

Enquiries: The Legal Officer KwaZulu-Natal Amafa and Research Institute 195 Langalibelele Street Pietermaritzburg 3201.

Telephone: (033) 394 6543 E-mail: cheryl.moodley@amafainstitute.org.za

Attention is drawn specifically to the provisions of Subsection 44 (1) and 44 (2) of the KwaZulu Natal Amafa and Research Institute Act, Act No 5 of 2018, which provides:-

(1) No person may damage, alter, redecorate, remove from its original position, subdivide or amend any plan –

(a) of a Heritage Landmark site; or

(b) of a site in respect of which a notice referred to in subsection (3) has been published, without the prior written approval of the Institute having been obtained on written application to the Institute.

(2) The Institute may –

(a) subject to the provisions of subsections (3), (4) and (5); and (b) after due consideration of all written representations and submissions, confer the special protection of Heritage Landmark status on sites which, in the opinion of the Institute, constitute important elements of the heritage of the Province, but which are not owned by the Provincial Government or a local authority, whereupon the Institute must –

(i) in terms of section 43(1), list the site in Schedule 2; and

(ii) list the site in the Register of Heritage Sites referred to in section 48.

Given under my hand at Pietermaritzburg on this 7th day of March, Two Thousand and Twenty-Two.

Dr /ixolisi Dlamuka

On behalf of the Council of the KwaZulu-Natal Amafa and Research Institute and in my capacity as Head of Secretariat and Administration, duly authorised

#### **GENERAL NOTICE 61 OF 2023**

NOTICE OF INTENTION TO LIST AS A HERITAGE LANDMARK in terms of Section 44(2) of the KwaZulu-Natal Amafa and Research Institute Act, Act No. 5 of 2018;

KINDLY TAKE NOTICE that the Council of the KwaZulu-Natal Amafa and Research Institute hereby gives notice in terms of Section 44(2) of the KwaZulu-Natal Amafa and Research Institute Act, Act No. 5 of 2018, of its intention to confer Heritage Landmark Status upon:

The property known as

#### THE GRAVESITE OF PHIKAMANI KASITHEKU KAMPANDE ZULU

#### (And an area within a 25m radius of the gravesite)

AND take further notice that the property:-

- (1) Is situated in the EMTHONJANENI LOCAL MUNICIPALITY at Farm Ekutuleni No. 6124
- (2) has the following rights: NIL.
- (3) Used as a gravesite and heritage site.
- (4) Consists of the following improvements and or structures: None
- (5) has GPS co-ordinates: -28.691609, 31.416445.
- (6) is owned by the Ekuthuleni Communal Property Association.

The Council intends to protect the Gravesite (having GPS co-ordinates: (28.691609, 31.416445) and an area within a 25-meter radius of the gravesite.

#### SIGNIFICANCE OF SITE

Phikamani kaSitheku kaMpande Zulu served the Municipal Native Affairs Department (later the Native Administration Department from its inception in 1916 under John Sydney Marwick, up until the time of the head of the Municipal Department of Bantu Administration, SB Bourquin. His service to the Department thus spanned over 43 years.

Mntwana (prince) Phika was born in December 1878. He was named Phikankani (defiance) because the Zulu were about to defy the British at the Anglo-Zulu War of 1879. He was the son of Sitheku and his grandfather was King Mpande.

At the age of 28 Phika worked for JS Marwick' in the Marwick and Morris as an African labourer to the gold mines and collieries.

When John Sydney Marwick was appointed the first manager of the Durban corporation's Natives Affairs Department in 1916 he recommended Phika be appointed Chief Induna of the department to advise him on matters relating to the Zulu, since Phika's royal lineage would add to the credibility of his administration with the labourers in Durban. Phika was a loyal Induna to Marwick.

Phika commanded the respect of people who frequented the Municipal Department of Native Administration. Department officials often consulted Phika about contentious issues and sought his expert opinion on matters; he often knew what people were discontented about in beer halls and the hostels. If he felt the situation required rectification or some discussion, he immediately approached his superiors. Often his concerns were taken seriously by officials administering the department, because, according to Mr. Bourquin, Phika was "the Department's ear on the ground".

As a member of the Zulu Royal family Phika was often asked to represent the King when foreign dignitaries visited. The Native Administration Department appointed Phika to train the Ngoma Dances for the British Royal Family visit to South Africa in 1947.

Phika's often sat on the veranda of the kwaMuhle building consulting with visiting Chiefs and people who came to the Department. Phika died in February 1959 at his home at Olongweni, near Melmoth.

The history of Africans in the twentieth century is largely that of hardship, subjugation, migration and disconnect. The migration of Africans to urban spaces was the last part of the economic project of colonialism. Often the gateway of all Africans in an urban setting was through the Native Affairs Department. This shift was characterised by a traumatic process of

dipping, humiliating body exploration / examination publicly and acceptance or rejection. Phika, being a senior member of the royal family, represented the connection of caring and subversion. While he was largely placed within the environment that required him to pacify Africans who were going through the KwaMuhle process, his presence became therapeutic to many Africans. Phika was entangled in many struggles of dispossession whether in the urban or rural landscape. In the 1930s for example, Phika, with AWG Champion, worked together on worker struggles in Durban. Meanwhile, he was working with rural communities to fight cattle curling and land struggles. Phika's stature as a member of the royal family often became a means through which the Zulus remain visible in an area that was considered outside of their geographical influence. Thus, the formal protection of Phika's gravesite enables us to rekindle the role that he played in shaping urban identities in Durban and other spaces.

The gravesite of Phika has a strong association with the life and work of Phika and contributes to an understanding of South Africa's cultural heritage. It is for this reason that the site, together with the social history associated with it deserves special protection.

Any interested or affected person/party is invited to make written representations or submissions regarding the intended listing of the site, within 30 days of the publication of this notice, to:

Enquiries: The Legal Officer KwaZulu-Natal Amafa and Research Institute 195 Langalibelele Street Pietermaritzburg 3201.

Telephone: (033) 394 6543 E-mail: cheryl.moodley@amafainstitute.org.za

Attention is drawn specifically to the provisions of Subsection 44 (1) and 44 (2) of the KwaZulu Natal Amafa and Research Institute Act, Act No 5 of 2018, which provides:-

(1) No person may damage, alter, redecorate, remove from its original position, subdivide or amend any plan –

(a) of a Heritage Landmark site; or

(b) of a site in respect of which a notice referred to in subsection (3) has been published, without the prior written approval of the Institute having been obtained on written application to the Institute.

(2) The Institute may –

(a) subject to the provisions of subsections (3), (4) and (5); and (b) after due consideration of all written representations and submissions, confer the special protection of Heritage Landmark status on sites which, in the opinion of the Institute, constitute important elements of the heritage of the Province, but which are not owned by the Provincial Government or a local authority, whereupon the Institute must –

(i) in terms of section 43(1), list the site in Schedule 2; and

(ii) list the site in the Register of Heritage Sites referred to in section 48.

Given under my hand at Pietermaritzburg on this 7th day of March, Two Thousand and Twenty-Two.

Dr Mxolisi Dlamuka

On behalf of the Council of the KwaZulu-Natal Amafa and Research Institute and in my capacity as Head of Secretariat and Administration, duly authorised

## PROVINCIAL NOTICES • PROVINSIALE KENNISGEWINGS

### PROVINCIAL NOTICE 450 OF 2023

|      |  | transport  |   | GAZETTE   |
|------|--|--|---|---|
| 1    |  | Transport  |   | LGKZNG48-2023-MAR   |
| 4    | AND AND AND  | Province of KwaZulu-Natal  |   | REGION: ALL   |
| 1)   | Application Nur  | nber: APP0145987   | 2)  | Gazette Number: LGKZNG48-2023-MAR   |
| 3)   | Applicant: NN M<br>ID NO. 99092200<br>Association: NO  |  | 4)  | Applicant Address:<br>P.O BOX 436<br>NQUTHU<br>3135   |
| 5)   | Existing Licenc<br>ID NO. 60022503   | e Holder: SC MBHELE<br>370087  | 6)  | Existing Licence Holder Address:<br>P O BOX 399<br>NQUTHU<br>KWAZULU-NATAL<br>3135  |
| 7)   | Type of applicat   | tion: RENEWAL AND DECEASED TRANSFER  | 8)  | Operating Licence Number: LGKZN0203000258   |
| 9)   | Vehicle Type: M  | IINIBUS  | 10)   | 1 X 15 (SEATED) + 0 (STANDING)  |
| 11)  | Region: UMZIN  | YATHI  |   |   |
| 12.2 | PASSENGERS M<br>3. ON THE RETL<br>4. ENTRY OR RA<br>MUST BE SUPPI<br>5. WITHOUT HAY<br>(B) OF ACT 22 O<br>BE SUPPLIED TI<br>6. AT RANKS, W<br>THE RANK, EXC<br>7. RANK PERMIT<br>PARTICULAR M<br>8. THE VEHICLE<br>9. THE ALLOCAT<br>GOOD FAITH AM<br>DUE TO IT HAVI<br>SUCH INSTANC | AAY BE PICKED UP ON ROUTE FROM LEAVING THE MAG<br>IRN TRIP TO NQUTHU, NO PASSENGERS MAY BE SET D<br>NNKING ON PRIVATE PROPERTY IS NOT PERMITTED WIT<br>LIED TO THE BOARD BEFORE UPLIFTING THE OPERATIN<br>VING ENTERED INTO AN AGREEMENT WITH THE OTHER<br>F 2000, PICKING UP OR SETTING DOWN OF PASSENGED<br>O THE BOARD.<br>(HETHER ON-STREET OR OFF-STREET, ONLY THE TAXIS<br>ESS VEHICLES MUST HOLD ELSEWHERE AT DESIGNAT<br>IS OR LETTERS OF AUTHORITY MUST BE PRODUCED W<br>AJOR TOWNS AND CITIES AND IN PARTICULAR IN RESP<br>MUST BE COVERED BY MOTOR VEHICLE INSURANCE A<br>TION OF ANY ROUTE OR PORTION OF HE ROUTE IS SUE<br>ID SUCH ROUTE WILL BE INVALID SHOULD IT TRANSPIR<br>NG BEEN APPROVED BASED ON INCORRECT OR FALSE<br>E THE OPERATING LICENCE MUST BE RETURNED TO TH | SISTERIAL OI<br>OWN UNTIL<br>HOUT THE I<br>NG LICENCE<br>OPERATOR<br>S ON SUCH<br>S THAT CAN<br>ED HOLDING<br>(HEN UPLIFT<br>S WELL AS<br>JECT TO THE<br>INFORMATI<br>INFORMATI | REACHING THE MAGISTERIAL DISTRICT OF NQUTHU.<br>WRITTENPERMISSION OF THE LANDLORD, A COPY OF WHICH<br>IS ON A COMMON ROUTE, AS CONTEMPLATED BY SECTION 88 (2)<br>I ROUTE IS NOT PERMITTED. A COPY OF SUCH AGREEMENT MUST<br>BE ACCOMMODATED IN THE DEMARCATED AREA MAY OCCUPY<br>3 ARREARS.<br>ING, IN RESPECT OF ALL RANKS IN MUNICIPAL ARREARS, IN<br>RR-PROVINCIAL DESTINATIONS.<br>PERSONAL LIABILITY INSURANCE.<br>IE CONDITION THAT HAS BEEN APPROVED AND ALLOCATED IN<br>IR OUTE OR PORTION THEREOF WILL, OR HAS CAUSED CONFLICT<br>ON SUPPLIED TO THE BOARD, OR AS A RESULT OF AN ERROR. IN |
| 12.2 | FROM NQUTHU<br>THROUGH ESHO<br>STANGER AND<br>STATION AND P<br>SMITH STREET,   | DWE, PROCEED ALONG R66,RIGHT INTO R102 TO NGINO<br>TO N2,RIGHT INTO R1020/N2 AND PROCEED DIRECT TO<br>ROCEED ALONG UMNGENI ROAD INTO SOLDIERS WAY,   | GINDLOVU A<br>DURBAN IN<br>RIGHT INTC<br>NUE TAXI RA  | I, PASSING THROUGH MELMOTH, RIGHT INTO R66 PASSING<br>ND PROCEED TO STANGER ALONG R102, PASSING THROUGH<br>TO R102 INTO UMNGENI ROAD (R102) SETTING DOWN AT DURBAN<br>D LEOPOLD STREET, LEFT INTO MARKET STREET, RIGHT INTO<br>NIK AND RETURN ALONG WARWICK A VENUE, RIGHT INTO ALICE<br>D NQUTHU ALONG THE FORWARD ROUTE IN REVERSE.   |
| 12.3 | FROM NQUTHU<br>NEWCASTLE,IN  |  |   | ER,INTO R34(P41),INTO R37,LEFT INTO N11 AND PROCEED TO<br>NEWCASTLE TAXI RANK RETURN TO NQUTHU ALONG THE  |
| 12.4 | FROM NQUTHU  | 0047669 - NQUTHU TO EMONDLO<br>TO EMONDLO TAXI RANK ALONG P54,TURN OFF AT MA<br>TURN ALONG THE FORWARD ROUTE IN REVERSE.   | SONDO CRC   | DSSING WHICH BECOMES R9 PICKING UP AND DROPPING OFF EN  |
| 12.5 | 2207GY2207J51  | 0047671 - NQUTHU TO VRYHEID  |   |   |
|      | BECOMES R14  | AND PROCEED TO JUNCTION OF VRYHEID AND MELMO   | TH ROADS W  | SECOMES R9,PROCEED ALONG MONDLO/GOBINSIMBI WHICH<br>VHICH BECOMES R43 AND PROCEED TO UTRECHT STREET IN<br>K AND RETURN ALONG THE FORWARD ROUTE IN REVERSE.  |
| 12.6 | FROM NQUTHU  | )0047657 - NQUTU TO EMPANGENI<br>TAXI RANK ALONG THE SAME ROUTE AS IN 3ABOVE,UF<br>:OMES MAIN ROAD AND PROCEED DIRECT TO EMPANG  | P TO NKWALI<br>ENI TAXI RA  | INI ALONG R66 AT KWALINI TURN LEFT INTO AND ALONG<br>NK AND RETURN THE FORWARD ROUTE IN REVERSE.  |

|      | transport         Department:         Transport         Province of KwaZulu-Natal  |                | GAZETTE<br>LGKZNG48-2023-MAR<br>REGION: ALL                     |  |  |
|------|--|----------------|---|--|--|
| 1)   | Application Number: APP0146705   | 2)             | Gazette Number: LGKZNG48-2023-MAR                               |  |  |
| 3)   | Applicant: SF MKHWANAZI<br>ID NO. 6309240686088<br>Association: KWAMBONAMBI LOCAL & LONG D. TAXI ASS.  | 4)             | Applicant Address:<br>P O BOX 1308<br>KWAMBONAMBI               |  |  |
| 5)   | Existing Licence Holder: NOT APPLICABLE<br>ID NO. NOT APPLICABLE   | 6)             | 3915<br>Existing Licence Holder Address:<br>NOT APPLICABLE      |  |  |
| 7)   | Type of application: NEW OPERATING LICENCE   | 8)             | Operating Licence Number: NOTAVAILABLE                          |  |  |
| 9)   | Vehicle Type: MINIBUS  | 10)            | 1 X 15 (SEATED) + 0 (STANDING)                                  |  |  |
| 11)  | Region: KING CETSHWAYO   |                |   |  |  |
| 12.1 | 2207UV22074410055893 - KWAMBONAMBI TO MTUBATUBA<br>FROM KWAMBONAMBI TAXI RANK IN REGIA STREET AT KWAMBONA<br>THE ROAD, TURN LEFT INTO N2 FREEWAY, PASS PENICUICK, TEZA,<br>ALTERNATIVE:<br>FROM KWAMBONAMBI TAXI RANK IN REGIA STREET AT KWAMBONA<br>THE ROAD, TURN LEFT ONTO N2 FREEWAY, PASS PENICUICK, TEZA<br>OFFLOAD AND RETURN WITHOUT PASSENGERS. | , SAFARI, KWAM | SANI.<br>THE ROAD (REGIA STREET), TURN RIGHT INTO P232, GO DOWN |  |  |
| 12.2 | 2207UV2207UV200055891 - SOKHULU TO KWAMBONAMBI<br>FROM SOKHULU TAXI RANK, GO DOWN MAPHELANE ROAD, PASS CASOLINE SAW MILL, PASS MALANGA PAN, PASS QEDUSIZI BOTTLE STORE, GO<br>ACROSS N2 FREEWAY, GO UP P232 ROAD, TURN LEFT TO REGIA STREET, GO DOWN THE ROAD TO KWAMBONAMBI TAXI RANK.  |                |   |  |  |
| 12.3 | 2207UV2207W310055890 - KWAMBONAMBI TO RICHARDS BAY<br>FROM KWAMBONAMBI TAXI RANK IN REGIA STREET AT KWAMBONA<br>TURN LEFT TO N2 FREEWAY, GO DOWN PASS MPOSA, PASS ENSEL<br>ROAD, GO DOWN TO CBD TAXI RANK AT RICHARDS BAY, OFFLOAD   | ENI, TURN LEFT | TO D249, GO UP THE ROAD TURNING LEFT TO KRUGERRAND              |  |  |
| 12.4 | 2207UV2209Q910055894 - KWAMBONAMBI TO NHLABANE RESERVE<br>FROM KWAMBONAMBI TAXI RANK IN REGIA STREET, GO DOWN THE<br>FREEWAY, TURN RIGHT INTO TANER ROAD, GO DOWN TO B-RANK,   |                |   |  |  |

|      |   | <b>transport</b> Department: Transport Province of KwaZulu-Natal  |  | <b>GAZETTE</b><br>LGKZNG48-2023-MAR<br>REGION: ALL   |
|------|---|---|--|--|
| 1)   | Application Nun   | nber: APP0149239  | 2)   | Gazette Number: LGKZNG48-2023-MAR  |
| 3)   | Applicant: JOSE<br>ID NO. 65030955<br>Association: NC   | 506082  | 4)   | Applicant Address:<br>596 E SECTION<br>EZAKHENI<br>LADYSMITH<br>3370   |
| 5)   | Existing Licence<br>ID NO. NOT APP  | B Holder: NOT APPLICABLE<br>PLICABLE  | 6)   | Existing Licence Holder Address:<br>NOT APPLICABLE   |
| 7)   | Type of applicat  | ion: NEW OPERATING LICENCE  | 8)   | Operating Licence Number: NOTAVAILABLE   |
| 9)   | Vehicle Type: M   | INIBUS  | 10)  | 1 X 15 (SEATED) + 0 (STANDING)   |
| 11)  | Region: UTHUK   | ELA   |  |  |
| 12.1 | HOUSE NO.E596<br>FROM HOUSE N<br>THE CORNER O<br>UP A 1 (ONE) CF<br>NO.E188 AND U-<br>ROLIHLAHLA DF<br>ROAD AND PRO<br>TO STEVE BIKO<br>UNKNOWN ROA<br>RIGHT AND TUR<br>AND THEN A U-1<br>STRAIGHT INTO<br>UMHLAKUVA ST<br>THE RIGHT AND<br>STREET) PROCC<br>ROAD AND TURI<br>JOINING PROTE<br>RIGHT BETWEEL<br>HAND SIDE, DRI<br>RIGHT TO SAFF,<br>TURN BACK TO<br>ON BURMA ROA<br>(FOUR) AGAIN A GAIN | F MGEDE AND NGÅGALO STRÉET AT HOUSE NO.E:<br>IILD AT HOUSE NO.E627 DRIVE TO NSINGIZI ROAD<br>IURN BACK TO NSINGIZI ROAD TURN LEFT DRIVE<br>IVE AND LEFT TURN SIGWALA ROAD DRIVE DOWN<br>CEED UP TO STEVE BIKO ROAD, TURN RIGHT IN TI<br>ROAD AND A RIGHT TURN INTO THANDANANI STR<br>D AND PICK UP 1 (ONE) CHILD AT THE CORNER OF<br>N INTO THE STEVE BIKO ROAD AND TAKE A LEFT<br>TURN BACK TO STEVE BIKO ROAD AND TAKE A LEFT<br>TURN BACK TO STEVE BIKO ROAD THEN ROLIHLAH<br>UNDLEBE ROAD AND TURN RIGHT AT ALBERT LU<br>REET AND TURN LEFT INTO UMHLABA ROAD AND<br>DRIVE STRAIGHT INTO UMHLADA STREET AND<br>PIC 20 STRAIGHT AND DRIVE TO MTHINI STREET AND<br>V LEFT AND BEFORE JOINING ROLIHLAHLA DRIVE<br>A DRIVE AND DRIVE STRAIGHT INTO TURN INTO JANT<br>A STREET AND DRIVE STRAIGHT INTO URNI NTO JANT<br>A STREET AND TURN LEFT INTO DRIVIDIAN ROAD /A<br>SAFFA STREET ON THE LEFT AND DRIVE STRAIGH<br>0, AND DROP OFF 3 (THREE) CHILDREN AT AGA | US STARTS THE<br>244, THEN DRIVE<br>AND TURN RIGH<br>TO NKONKA STR<br>I INTO SINQAWE I<br>0 ISIZINTI STREE<br>EET THEN PICK L<br>THEKWANE ROA<br>TURN INTO UBUH<br>ILA DRIVE PROCC<br>THULI DRIVE TAK<br>PICK UP 1 (ONE)<br>CK UP 2 (TWO) KII<br>0 DRIVE UP AND F<br>P333 AND PICK U<br>P333 AND PICK U<br>D DRIVE UP AND F<br>P333 AND PICK U<br>D ORIVE UP AND F<br>CIAVALE FRIMAF<br>THA STREET THE<br>AND DROP OF 3 (<br>T JOINING CENT<br>RMAN PRIMARY<br>OAD WITH M.C VA | DAY AT S:50AM AND MAKE THE 1ST PICK UP OF 1 (ONE) CHILD AT<br>DOWN A LITTLE ON THE NEXT STREET ON MGEDE STREET PICK<br>T O MBALANE STREET THEN PICK UP 1 (ONE) CHILD AT HOUSE<br>EET ON YOUR RIGHT: THENDEKE ROAD RIGHT TURN TO<br>ROAD, PICK UP 1 (ONE) CHILD AT HOUSE NO.E2254 AT SINOAWE<br>T AND PICK UP 1 (ONE) CHILD AT HOUSE NO.E2116 AND U-TURN<br>IP 1 (ONE) CHILD AT HOUSE NO.E1116 AND U-TURN<br>UP 1 (ONE) CHILD AT HOUSE NO.E1116 AND U-TURN<br>D AT HOUSE NO.E1329, PROCCED TO ROLIHLAHLA DRIVE TO THE<br>ILALU STREET AND PICK UP 1 (ONE) CHILD AT HOUSE NO.E1126<br>AND PICK 1 (ONE) CHILD AT HOUSE NO.E1026 AND PROCCED<br>E LEFT ON THE UNKNOWN ROAD AND TURN LEFT AGAIN INTO<br>CHILD AT HOUSE NO.E2727 AND PROCCED INTO UMDONI ROAD ON<br>DS AT HOUSE NO.E674 AT UMHLALO STREET (EBANTWANA<br>OCK UP 1 (ONE) CHILD AT THE CORNER PROCCED UP ON UMTHININ<br>P 1 (ONE) CHILD AT HOUSE NO.E2423 DRIVING UP STRAIGHT<br>TINUE DRIVING AND TURN LEFT AGAIN YOUR<br>RY SCHOOL AND U-TURN BACK TO PROTEA DRIVE INTO THE RIGHT<br>N TURN LEFT TO KANDAHAR AVENUE AND DRIVE STRAIGHT TURN<br>THREE) CHILD RAT ALOE PARK PRIMARY SCHOOL THER U-<br>NARY ROAD, DRIVE STRAIGHT UP UNTIL YOU TURN LEFT AGAIN<br>SCHOOL AND CONTINUE ON BURMA ROAD AND AND ORIVE STRAIGHT TURN<br>THREE) CHILDREN AT ALOE PARK PRIMARY SCHOOL THER U-<br>ENARY ROAD, DRIVE STRAIGHT UP UNTIL YOU TURN LEFT AGAIN<br>SCHOOL AND CONTINUE ON BURMA ROAD AND AND OROP OFF 4<br>RWAN PRIMARY SCHOOL, ALL THESE DELIVERIES END BEFORE |

|      | transport         Department:         Transport         Province of KwaZulu-Natal  |                        | <b>GAZETTE</b><br>LGKZNG48-2023-MAR<br>REGION: ALL   |
|------|--|------------------------|--|
| 1)   | Application Number: APP0149863   | 2)                     | Gazette Number: LGKZNG48-2023-MAR  |
| 3)   | Applicant: GB ZULU<br>ID NO. 6203070856087<br>Association: KWA-MASHU TAXI OWNERS ASSOCIATION   | 4)                     | Applicant Address:<br>44 STRAWBERRY ROAD<br>NEWLANDS WEST<br>4037  |
| 5)   | Existing Licence Holder: SR ZULU<br>ID NO. 6702115350089   | 6)                     | Existing Licence Holder Address:<br>P O BOX 76242<br>MARBLE RAY, NEWLANDS WEST<br>DURBAN, KWA ZULU NATAL<br>KWA-ZULU NATAL<br>4035 |
| 7)   | Type of application: DECEASED TRANSFER AND NEW OPERATING LICENCE   | 6 8)                   | Operating Licence Number: LKNKZN0131388  |
| 9)   | Vehicle Type: MINIBUS TAXI   | 10)                    | 1 X 9-16 (SEATED) + 0 (STANDING)   |
| 11)  | Region: GREATER NORTH  |                        |  |
| 12.1 | 2206UW21004R00048158 - KWA-MASHU TOWNSHIP TO DURBAN  |                        |  |
|      | FROM KWA-MASHU TAXI RANK, INTO MALANDELA ROAD, INTO INANDA R<br>ALONG THE WESTERN FREEWAY (N3), LEFT INTO BEREA ROAD NORTH, I<br>INTO COMMERCIAL, LEFT INTO FIELD STREET TO SOLDIER'S WAY TAXI R   | INTO OLD               | INANDA HIGHWAY, RIGHT INTO N2, INTO WESTERN FREEWAY (N3)<br>DUTCH ROAD, ALICE STREET, RIGHT INTO GREY STREET, LEFT                 |
|      | FROM COMMERCIAL ROAD, TURN RIGHT INTO GARDNER STREET, RIGHT  | INTO PIN               | E STREET TO WESTERN FREEWAY.   |
|      | FROM SOLDIER'S WAY TAXI RANK, TO FIELD STREET, LEFT INTO LEOPO<br>N2, INANDA ROAD OFF-RAMP, INANDA HIGHWAY, MALANDELA ROAD.  | LD STREE               | T, TO CANNONGATE ROAD, INTO WESTERN FREEWAY (N3), INTO   |
| 12.2 | 2206UB21004R00048164 - FROM KWAMASHU SECTIONS C,D,& B,K & J ANE  | D L & M TO             | DURBAN   |
|      | 2.1 C, D & B:  |                        |  |
|      | UBUBANE ROAD, RIGHT INTO ISIGWEGWE ROAD, INTO ISIPINGO ROAD, L<br>ROAD, INTO INANDA HIGHWAY, RIGHT INTO N2, INTO WESTERN FREEWA<br>DUTCH ROAD, ALICE STREET, RIGHT INTO GREY STREET, LEFT INTO CO  | Y (N3) ALC             | ONG WESTERN FREEWAY (N3), LEFT TO BEREA ROAD NORTH, OLD  |
|      | ALTERNATIVELY.   |                        |  |
|      | FROM COMMERCIAL ROAD, RIGHT GARDNER STREET, RIGHT INTO PINE  | STREET IN              | ITO WESTERN FREEWAY.   |
|      | ALTERNATIVELY.   |                        |  |
|      | MALANDELA ROAD, M25, N2, INTO WESTERN FREEWAY (N3).  |                        |  |
|      | 2.2 K & J  |                        |  |
|      | NKONJANE ROAD, LEFT INTO SIGWACA ROAD, RIGHT INTO PHOTHWE RO<br>MKHIWANE ROAD, RIGHT INTO NYALA ROAD, INTO UNDLONDLO ROAD, R<br>RIGHT INTO NZ INTO WESTERN FREEWAY (N3) EAST BOUND, ALONG TO'<br>ROAD, ALICE STREET, RIGHT INTO GREY STREET, LEFT INTO COMMERCI    | IGHT INTO              | ) MALANDELA ROAD, INANDA ROAD, INTO INDANDA HIGHWAY,<br>FREEWAY (N3), LEFT TO BEREA ROAD NORTH,INTO OLD DUTCH                      |
|      | ALTERNATIVELY  |                        |  |
|      | FROM COMMERCIAL ROAD, RIGHT INTO GARDNER STREET, RIGHT INTO  | PINE STRI              | EET TO WESTERN FREEWAY.  |
|      | ALTERNATIVELY.   |                        |  |
|      | MALANDELA ROAD, M25, N2, INTO WESTERN FREEWAY (N3).  |                        |  |
|      | 2.3. L & M:  |                        |  |
|      | BHEJANE ROAD, RIGHT INTO HLOBANE ROAD, LEFT INTO LUTHULI ROAD<br>MALANDELA ROAD, INTO INANDA ROAD, INTO INANDA HIGHWAY, RIGHT I<br>FREEWAY (N3), LEFT TO BEREA ROAD, INTO OLD DUTCH ROAD, ALICE ST<br>FIELD STREET, TO SOLDIER'S WAY TAXI RANK.                    | NTO N2 W               | ESTERN FREEWAY (N3) EAST BOUND, ALONG TO WESTERN   |
|      | ALTERNATIVELY.   |                        |  |
|      | FROM COMMERCIAL ROAD, RIGHT INTO GARDNER STREET, RIGHT INTO  | PINE STRI              | EET TO WESTERN FREEWAY.  |
|      | ALTERNATIVELY.   |                        |  |
|      | MALANDELA ROAD, M25, N2, INTO WESTERN FREEWAY (N3).  |                        |  |
|      | ALTERNATIVELY.   |                        |  |
|      | NYALA ROAD, LEFT INTO PHITHI, INTO MDONI ROAD, NYALA, INTO MBONI<br>MAKHATHINI ROAD, LEFT INTO MLANGENI ROAD, LEFT INTO NTOMBELA I<br>WESTERN FREEWAY (N3) EAST BOUND, ALONG TO WESTERN FREEWAY<br>RIGHT INTO GREY STREET, LEFT INTO COMMERCIAL, LEFT INTO FIELD S | ROAD INT<br>(N3), LEF1 | D INANDA ROAD, INTOINANDA HIGHWAY, RIGHT INTO N2 INTO<br>TO BEREA ROAD NORTH, INTO OLD DUTCH ROAD, ALICE STREET,                   |
|      | ALTERNATIVELY.   |                        |  |
|      | FROM COMMERCIAL ROAD, RIGHT INTO GARDNER STREET, RIGHT INTO  | PINE STRI              | EET TO WESTERN FREEWAY.  |
|      | ALTERNATIVELY.   |                        |  |
|      | MALANDELA ROAD, M25, N2 INTO WESTERN FREEWAY (N3).   |                        |  |
|      |  |                        |  |

|       |                                    | transport  |   | GAZETTE  |
|-------|------------------------------------|--|---|--|
| 2     |                                    | Department:  |   |  |
|       |                                    | Transport  |   |  |
|       | Summer State                       | Province of KwaZulu-Natal  |   | REGION: ALL  |
| 12.3  | 2206UW2206RK00                     | 0048168 - KWA-MASHU TO PINETOWN  |   |  |
|       | MALANDELA ROA                      | D, LEFT INTO BHEJANE ROAD, ALONO   | NPROVED TAXI RANK IN PINETOWN VIA BESTEF<br>3 BHEJANE ROAD, LEFT INTO SIBISI ROAD, RIGH<br>25 ON- RAMP AND PROCEED TO BESTER'S TAXI F               | T INTO NYALA ROAD, RIGHT INTO BHUNGEZI   |
|       |                                    | ELA ROAD, LEFT INTO BHEJANE ROAD<br>OSSROADS TAXI RANK.  | ), RIGHT INTO ZULU ROAD, LEFT INTO NTOMBEL/   | A ROAD, LEFT INTO MALANDELA ROAD AND   |
|       | INTO THE N2, RIG                   |  | Y OF THE ROUTES ABOVE INTO AND ALONG MAL<br>ST.JOHN AVENUE, RIGHT INTO OLD MAIN ROAD  |  |
| 12.4  |                                    | 0048169 - KWA-MASHU TO STANGER   |   |  |
|       | ALONG MALANDE                      | LA ROAD, RIGHT INTO M25, LEFT INTO   | OVED TAXI RANK IN STANGER TO VERULAM<br>O THE N2, ALONG THE N2 LEFT INTO M41, ALONG<br>GHT INTO R102, PROCEED ALONG R102, PROCEE                    | G THE M41 RIGHT INTO WICK STREET, LEFT<br>ED ALONG R102 TO STANGER DIRECT AND  |
| 12.5  | 2206UW2206RK00                     | 0048170 - KWA-MASHU TO PINETOWN  |   |  |
| 12.6  | INTO OLD MAIN R                    | .D, INANDA ROAD, INANDA HIGHWAY,<br>OAD (M31),LEFT INTO CROMPTON ST<br>1048172 - KWA-MASHU TO VERULAM        | RIGHT INTO THE M19, ALONG M19,LEFT INTO SH<br>REET, RIGHT INTO HILL STREET AND PROCEED  | IEPSTONE ROAD, INTO BEVISS ROAD, RIGHT<br>TO THE TAXI RANK IN HILL STREET.     |
|       |                                    |  | HUNSLET ROAD, RIGHT INTO ABERDARE DRIVE,  | LEFT INTO PHOENIX HIGHWAY, LEFT INTO   |
|       | R102, ALONG R10<br>R102, ALONG R10 | )2, RIGHT INTO WICKS STREET, LEFT<br>)2, RIGHT INTO NORTHERN DRIVE, RIO<br>9 BHUNGEZI ROAD, LEFT INTO NYALA, | INTO IRELAND STREET, RIGHT INTO MOSS STRE<br>SHT INTO PHOENIX HIGHWAY, RIGHT INTO INDU:<br>RIGHT INTO BHEJANE ROAD AND PROCEED TO                   | ET RIGHT INTO WICKS STREET, LEFT INTO<br>STRIAL PARK ROAD, INTO NTUZUMA ACCESS |
| 12.7  |                                    | 0048173 - KWA-MASHU TO POINT   |   |  |
|       | ROAD, RIGHT INT                    | O BRICKHILL ROAD, INTO POINT ROA   |   |  |
|       |                                    | M POINT ROAD, RIGHT INTO BAY TER<br>MALANDELA ROAD, INTO KWA-MASHU   | RACE ROAD, RIGHT INTO STANGER STREET, IN<br>TAXI RANK.  | TO ARGYLE ROAD, INTO UMGENI ROAD, INTO   |
| 12.8  |                                    | 048174 - KWA-MASHU TO KWA-MASHU  |   |  |
|       | ROAD, LEFT INTO<br>PHEPHELO ROAD   | ) SIKHINDI ROAD, LEFT INTO GIYA RO/<br>D, RIGHT INTO MQHINO ROAD, RIGHT I<br>, INTO SIGWEGWE ROAD, INTO UMSU | K (UMSUNDUZI ROAD) INTO AMANZIMTOTI ROAE<br>AD, RIGHT INTO<br>INTO THABATHA ROAD, RIGHT INTO SIKHINDI RC<br>NDUZI ROAD TO KWA-MASHU TAXI RANK (UMSU | DAD AND BACK TO ISIHLABELELO ROAD, VIA   |
| 12.9  | 2206UW2206UW0                      | 0048175 - CROSSROADS TO KWA-MAS  | SHU   |  |
|       | RIGHT INTO AMAI                    | NZIMTOTI ROAD, RIGHT INTO ISIPING  | DELA ROAD, INTO UBUBANE ROAD, RIGHT INTO S<br>O ROAD AND RETURN BACK ALONG THE SAME F   | ROUTE.   |
|       | LUTHULI ROAD, F                    |  | FION VIA MALANDELA ROAD, RIGHT INTO NTOME<br>INTO HLOBANI ROAD, LEFT INTO BHEJANE ROAD  |  |
| 12.10 |                                    | 0048176 - KWA-MASHU TOWNSHIP TO  | KWA-MASHU L & M   |  |
|       |                                    | IU TO CROSSROADS.  |   |  |
|       |                                    |  | ELA ROAD, LEFT INTO BHEJANE ROAD, RIGHT IN<br>DAD, LEFT INTO NTOMBELA ROAD INTO MALAND  |  |
|       | 10.2 FROM KWA-M                    | MASHU TO M SECTION (NHLUNGWANE   | Ξ).   |  |
|       |                                    |  | LEFT INTO BHEJANE ROAD, LEFT INTO NYALA R<br>NTUZUMA ACCESS ROAD, RIGHT INTO M25, INTO  |  |
|       | 10.3 FROM KWA-M                    | MASHU TO BESTER  |   |  |
|       |                                    |  | DELA ROAD, INTO BHEJANE ROAD, LEFT INTO S<br>DAD, TO BESTER RANK AND RETURN ALONG TH  |  |
|       |                                    | MASHU TO L SECTION   |   |  |
|       |                                    | I RANK INTO MALANDELA ROAD, INTO<br>DIMBONDWE ROAD, LEFT INTO PHITH  | ) BHEJANE ROAD, LEFT INTO NYALA ROAD, INTO<br>II ROAD,DIRECT AND RETURN.  | MBONDWE ROAD, RIGHT INTO INGCEBO   |
|       | 10.5 FROM KWA-M                    | MASHU TAXI RANK TO N SECTION.  |   |  |
|       |                                    |  | D, INTO BHEJANE ROAD, LEFT INTO NYALA ROAI<br>I INTO UMATHINTA DRIVE, LEFT INTO IBOHLOLO  |  |
|       | 10.6 KWA-MASHU                     | TAXI RANK TO K & J.  |   |  |
|       |                                    | ROAD, LEFT INTO QOPHAMUTHI ROAD  | D, RIGHT INTO MKHIWANE ROAD, LEFT INTO MC,<br>D, LEFT INTO SAGWACA ROAD, RIGHT INTO NKOI  |  |



transport Department: Transport Province of KwaZulu-Natal



LGKZNG48-2023-MAR

**REGION: ALL** 

12.11

2206UW2206UW00049427 - CONDITIONS: 1. PASSENGERS MAY BE PICKED UP AND /OR SET DOWN ONLY AT DESIGNATED TAXI RANKS OR TAXI STOPS, WHICH SHALL EXCLUDE BUS STOPS. 2. ENTRY OR RANKING ON PRIVATE PROPERTY IS NOT PERMITED WITHOUT THE WRITTEN PERMISSION OF THE LANDLORD, A COPY OF WHICH MUST

2. ENTRY OR RANKING ON DRIVATE PROPERTY IS NOT PERMITED WITHOUT THE WRITTEN PERMISSION OF THE LANDLORD, A COPY OF WHICH MUST BE SUPPLIED TO THE BOARD. 3. WITHOUT HAVING ENTERED INTO AN AGREEMENT WITH OTHER OPERATORS ON A COMMON ROUTE AS CONTEMPLATED BY SECTION 88(2)(B)OF ACT 22 OF 2000, THE PICKING UP OR SETTING DOWN OF PASSENGERS ON SUCH ROUTE IS NOT PERMITTED. A COPY OF SUCH AGREEMENT MUST BE SUPPLIED TO THE BOARD. 4. A RANKS, WHETHER ON-STREET OR OFF-STREET, ONLY THE TAXIS THAT CAN BE ACCOMODATED IN THE DEMARCATED AREA MAY OCCUPY THE RANK. EXCESS VEHICLES MUST HOLD ELSEWHERE. 5. RANK PERMITS OR LETTERS OF AUTHORITY MUST BE PRODUCED IN RESPECT OF ALL RANKS IN MUNICIPAL AREA, IN PARTICULAR MAJOR TOWNS AND CITIES AND IN PARTICULAR INTER-PROVINCIAL DESTINATIONS. 6. THE ALLOCATION OF ANY ROUTE OR PORTION OF A ROUTE IS SUBJECT TO THE CONDITION THAT IT HAS BEEN APPROVED AND ALLOCATED IN GOOD FAITH AND THAT SUCH ROUTE WILL BE INVALID SHOULD IT TRANSPIRE THAT THE ROUTE OR PORTION THEREOF WILL, OR HAS CAUSED CONFLICT DUE TO IT HAVING BEEN APPROVED BASED ON INCORRECT OR FALSE INFORMATION SUPPLIED TO THE BOARD OR AS A RESULT OF AN ERRORS. IN SUCH INSTANCE THE OPERATING LICENCE MUST BE RETURNED TO THE BOARD FOR CORRECTION. 7. THE VEHICLE MUST BE COVERED BY MOTOR VEHICLE INSURANCE AS WELL AS PERSONAL LIABILITY INSURANCE.

| 2    | transport<br>Department:<br>Transport<br>Province of KwaZulu-Natal   |                                       | GAZETTE<br>LGKZNG48-2023-MAR<br>REGION: ALL             |
|------|--|---------------------------------------|---|
| 1)   | Application Number: APP0150060   | 2)                                    | Gazette Number: LGKZNG48-2023-MAR                       |
| 3)   | Applicant: ZC MASOMBUKA<br>ID NO. 8205065858083<br>Association: NOT AVAILABLE  | 4)                                    | Applicant Address:<br>P.O BOX 14575<br>MADADENI<br>2951 |
| 5)   | Existing Licence Holder: NOT APPLICABLE<br>ID NO. NOT APPLICABLE   | 6)                                    | Existing Licence Holder Address:<br>NOT APPLICABLE      |
| 7)   | Type of application: NEW OPERATING LICENCE   | 8)                                    | Operating Licence Number: NOTAVAILABLE                  |
| 9)   | Vehicle Type: OTHER  | 10)                                   | 1 X 7 (SEATED) + 0 (STANDING)                           |
| 11)  | Region: AMAJUBA  |                                       |   |
| 12.1 | KZPRERC2904389 - HOUSE E7683 SECTION 5, MADADENI TO KII<br>STARTING FROM HOUSE E7683 SECTION 5, MADADENI, DRIVE /<br>FOR THE DAY FROM HOMES, DRIVE WITH PATIENTS TRANSPOI<br>TRANSPORT PATIENTS BACK HOME USING THE SAME ROUT IN | AROUND AMAJUBA P<br>RTING THEM TO THE | REGION AND AROUND TO COLLECT PATIENTS ON THE SCHEDULE   |

|      | transport<br>Department:<br>Transport<br>Province of KwaZulu-Natal   |  | GAZETTE<br>LGKZNG48-2023-MAR<br>REGION: ALL  |
|------|--|--|--|
| 1)   | Application Number: APP0150695   | 2)   | Gazette Number: LGKZNG48-2023-MAR  |
| 3)   | Applicant: NB MATHONSI<br>ID NO. 8811095755080<br>Association: NHLALAKAHLE TAXI ASSOCIATION  | 4)   | Applicant Address:<br>E714 KHOMBA ROAD<br>GREYTOWN<br>3250   |
| 5)   | Existing Licence Holder: NOT APPLICABLE<br>ID NO. NOT APPLICABLE   | 6)   | Existing Licence Holder Address:<br>NOT APPLICABLE   |
| 7)   | Type of application: NEW OPERATING LICENCE   | 8)   | Operating Licence Number: NOTAVAILABLE   |
| 9)   | Vehicle Type: MINIBUS  | 10)  | 1 X 15 (SEATED) + 0 (STANDING)   |
| 11)  | Region: UMGUNGUNDLOVU  |  |  |
| 12.1 | 2202C82202C700052436 - NHLALAKAHLE TO GREYTOWN<br>FROM APPROVED TAXI RANK, PASS BUHLEBUYEZA SECONDARY SCH<br>ZAG ROAD, INTO GWANA ROAD, INTO NGWENYA ROAD, INTO SOKHAB<br>INTO ZONDI ROAD, INTO INDUNA AVENUE, INTO FRANCE ROAD, INTO /<br>ROAD, INTO LOUIS BOTHA AVENUE, INTO BROWING STREET, INTO PI<br>CATHCART STREET, INTO YORK STREET, COOPER STREET, INTO SA<br>CULLUM STREET, INTO HARDING STREET, INTO SCOTT STREET, INTO<br>APPROVED TAXI RANK.OFFLOAD, LOAD AND RETURN ALONG FORWAF | ASE ROAD, M<br>ANGOLA ROA<br>INE STREET,<br>GEANT STRE<br>SLATTER ST | ITHEMBU ROAD, INTO COCHRAINE ROAD, INTO MAKHWACA ROAD,<br>D, INTO HOSPITAL ROAD, INTO DR.GORDIN, INTO DR.ELLIOT<br>INTO DURBANSTREET, INTO VOORTREKKER STREET, INTO<br>ET, INTO SHEPSTONE STREET, INTO ERSKINE STREET, INTO MC<br>REET, INTO KELLY STREET, INTO BELL STREET, INTO GREYTOWN |
| 12.2 | KZPRERC2772285 - NHLALAKAHLE TO GREYTOWN HUMAN SETTLEMEN<br>FROM APPROVED TAXI RANK PASS BUHLEBUYEZA SECONDARY SCHO<br>ROAD STRAIGHT UP TO GREYTOWN SLUMS CLEARANCE HUMAN SETT<br>AGAIN WITH OLD CEMETRY ROAD, TURN RIGHT INTO BELL STREET PA<br>WRIGHT INTO VOORTREKKER STREET, PINE STREET, YORK STREET,<br>USING THE SAME ROUTE PICK AND DROP UP TO BELL STREET INTO G<br>FORWARD ROUTE IN REVERSE.   | DOL ÀND INT<br>TLEMENTS R<br>ASS SEAURG<br>CATHCART S                | D MAPHANGA ROAD OR KOMBA TURN RIGHT TO OLD CEMETRY<br>DVING AROUND THE PLACE PICK AND DROP AND RETURN BACK<br>ENT STREET PICK AND DROP @DURBAN STREET, TURN LEFT OR<br>TREET, COOPER STREET PICK AND DROP AND RETURN BACK  |

|      | transport           Department:           Transport           Province of KwaZulu-Natal  | GAZETTE<br>LGKZNG48-2023-MAR<br>REGION: ALL   |
|------|--|---|
| 1)   | Application Number: APP0150697   | 2) Gazette Number: LGKZNG48-2023-MAR  |
| 3)   | Applicant: NB MATHONSI<br>ID NO. 8811095755080<br>Association: NHLALAKAHLE TAXI ASSOCIATION  | 4) Applicant Address:<br>E714 KHOMBA ROAD<br>GREYTOWN<br>3250   |
| 5)   | Existing Licence Holder: NOT APPLICABLE<br>ID NO. NOT APPLICABLE   | 6) Existing Licence Holder Address:<br>NOT APPLICABLE   |
| 7)   | Type of application: NEW OPERATING LICENCE   | 8) Operating Licence Number: NOTAVAILABLE   |
| 9)   | Vehicle Type: MINIBUS  | 10) 1 X 15 (SEATED) + 0 (STANDING)  |
| 11)  | Region: UMGUNGUNDLOVU  |   |
| 12.1 | ZAG ROAD, INTO GWANA ROAD, INTO NGWENYA ROAD, INT<br>INTO ZONDI ROAD, INTO INDUNA AVENUE, INTO FRANCE RC<br>ROAD, INTO LOUIS BOTHA AVENUE, INTO BROWNING STREE<br>CATHCART STREET, INTO YORK STREET, COOPER STREET | DARY SCHOOL, AND INTO MAPHANGA ROAD, INTO KOMBA ROAD, INTO JABULA, INTO ZIG-<br>O SOKHABASE ROAD, MTHEMBU ROAD, INTO COCHRAINE ROAD, INTO MAKHWACA ROAD,<br>DAD, INTO ANGOLA ROAD, INTO HOSPITAL ROAD, INTO DR.GORDIN, INTO DR.ELLIOT<br>ET, INTO PINE STREET, INTO UNBANSTREET, INTO VOORTREKKER STREET, INTO<br>INTO SARGEANT STREET, INTO SHEPSTONE STREET, INTO ERSKINE STREET, INTO MC<br>EET, INTO SARGEANT STREET, INTO SHEPSTONE STREET, INTO BELL STREET, INTO GREYTOWN<br>G FORWARD ROUTE IN REVERSE. |
| 12.2 | ROAD STRAIGHT UP TO GREYTOWN SLUMS CLEARANCE HI<br>AGAIN WITH OLD CEMETRY ROAD, TURN RIGHT INTO BELL<br>WRIGHT INTO VOORTREKKER STREET, PINE STREET, YOR   | SETTLEMENTS (SLUMS CLEARANCE ERF 1203)<br>DARY SCHOOL AND INTO MAPHANGA ROAD OR KOMBA TURN RIGHT TO OLD CEMETRY<br>JMAN SETTLEMENTS ROVING AROUND THE PLACE PICK AND DROP AND RETURN BACK<br>STREET PASS SEAURGENT STREET PICK AND DROP @DURBAN STREET, TURN LEFT OR<br>STREET, CATHCART STREET, COOPER STREET PICK AND DROP AND RETURN BACK<br>ET INTO GREYTOWN TAXI RANK OFFLOAD AND LOAD AND RETURN BACK ALONG   |

|      |  | <b>transport</b> Department: Transport Province of KwaZulu-Natal   |  | <b>GAZETTE</b><br>LGKZNG48-2023-MAR<br>REGION: ALL  |
|------|--|--|--|---|
| 1)   | Application Num  | iber: APP0150711   | 2)   | Gazette Number: LGKZNG48-2023-MAR   |
| 3)   | Applicant: B ZIT<br>ID NO. 97112959<br>Association: ZA   |  | 4)   | Applicant Address:<br>P.O BOX 12855<br>MBAYIMBAYI<br>MURCHISON<br>4250  |
| 5)   | Existing Licence<br>ID NO. NOT APP   | Holder: NOT APPLICABLE<br>LICABLE  | 6)   | Existing Licence Holder Address:<br>NOT APPLICABLE  |
| 7)   | Type of applicat   | ion: NEW OPERATING LICENCE   | 8)   | Operating Licence Number: NOTAVAILABLE  |
| 9)   | Vehicle Type: M  | INIBUS   | 10)  | 1 X 15 (SEATED) + 0 (STANDING)  |
| 11)  | Region: UGU-OG   | GWINI  |  |   |
| 12.1 | FORWARD ROU'<br>FROM APPROVE<br>INTO REYNOLDS<br>PROCEED ALON<br>AMANZIMITOTI A<br>AT ISIPINGO, RE<br>ALONG M4 AND<br>RANK 61A ON BI<br>RETURN ROUTE<br>FROM APPROVE<br>STREET AND TU<br>ALONG N2 PASS<br>STREET LEFT IN | D TAXI RANK PORT SHEPSTONE PROCEED ALONG RYDE<br>S STREET PROCCED AND TURN LEFT INTO CONNER STRE<br>G R102 AFTER MHLUNGWA BRIDGE TURN RIGHT TO JOIN<br>ND TURN LEFT INTO M4, PROCEED ALONG N2 AND TURN<br>UNION, MEGA CITY, WEMA AND PROCEED ALONG ANF TU<br>CROSS SMITH (ANTON LEMBEDE STREET), CROSS WEST<br>ROKS STREET OFF-LOAD PASSENGERS.<br>D TAXI RANK 61A BROOK STREET PROCEED AND JOIN W<br>RN RIGHT INTO SMITH STREET (ANTON LEMBEDE) PROC<br>UMTHWALUME, PROCEED TURN LEFT INTO R102, PROC | EET, PROC<br>I N2, PROC<br>LEFT INTC<br>JRN RIGH<br>STREET (<br>VEST STREE<br>EED TURN<br>EED PASS<br>TREET TU | TURN LEFT INTO DENIS SHEPSTONE STREET AND TURN RIGHT<br>SEED AND TURN RIGHT INTO AIKEN STREET JOIN R102 NORTH,<br>SEED ALONG AND PASS SCOTTBURGH, PASS UMKOMAAS, PASS<br>D M4 OR TURN LEFT INTO JOINER ROAD, PROCEED AND OFF-LOAD<br>I INTO HIMALAYA ROAD AND TURN LEFT JOIN M4 PROCEED<br>DR PIXLEY KASEME) AND JOIN BROOK STREET, PROCEED TO<br>SET (DR PIXLEY KASEME) AND PROCEED TURN RIGHT INTO BROAD<br>LEFT TO M4 SOUTH PROCEED AND JOIN X2 SOUTH, PROCEED<br>HIBBERDENE PROCEED ALONG R102 TURN RIGHT INTO AIKEN<br>IRN LEFT INTO DENIS SHEPSTONE TURN RIGHT INTO RYDER<br>N THE ROAD BEFORE DESTINATION. |
| 12.2 | FORWARD ROU<br>FROM PORT SHI<br>IZINGOLWENI, H<br>RIGHT INTO UM<br>RETURN:<br>FROM APPROVE<br>TSOLO, QUMBU,  | EPSTONE TAXI RANK TURN RIGHT INTO MANDELA DRIVE,<br>ARDING, LEFT INTO N2 PASS KOKSTAD, PASS MT AYLIFF<br>(ATA TAXI RANK.<br>ID TAXI RANK IN UMTATA TURN LEFT INTO MADEIRA STRI   | , QUMBU, <sup>-</sup><br>EET TURN<br>STON, BOB   | TSOLO, MT FRERE PROCEED TO UMTATA INTO MADEIRA STREET<br>RIGHT INTO N2 PROCEED ALONG N2 PASS MOUNT FRERE,<br>30YI AND PROCEED, TURN LETT INTO MANDELA DRIVE, PROCEED  |
| 12.3 | FORWARD ROU<br>FROM APPROVE<br>INTO REYNOLDS<br>INTO N2 PROCE<br>VOSLOORUS, PF<br>RETURN:<br>FROM APPROVE<br>N3 AND TURN RIGHT INT<br>TURN RIGHT INT   | D TAXI RANK IN PORT SHEPSTONE PROCEED ALONG RY<br>STREET, TURN LEFT INTO CONNOR STREET TURN RIGH<br>ED AND TURN LEFT INTO R603, PROCEED AND TURN RIG<br>ROCEED INTO HARROW ROAD, ANDERSON STREET TO W<br>D TAXI RANK IN WANDERERS STREET TAXI RANK IN JOH<br>GHT INTO R603 TO UMBUMBULU TURN RIGHT INTO N2, P  | IT INTO AII<br>HT INTO N<br>'ANDERER<br>ANNESBU<br>ROCCED /<br>HT INTO R                                       | RG PROCEED TO N3, PROCEED TO PIETERMARITZBURG ALONG<br>ALONG AND TURN LEFT INTO R102 PASS HIBBERDENE, PROCEED<br>EYNOLDS STREET LEFT INTO DENIS SHEPSTONE STREET RIGHT  |
| 12.4 | KZPRERC280815<br>FORWARD ROU<br>FROM APPROVE<br>TURN RIGHT INT<br>PROCEED AND T<br>TURN RIGHT INT<br>RETURN:<br>FROM APPROVE<br>SOUTH PROCEE<br>CONNOR STREE   | 3 - PORT SHEPSTONE TO UMZINTO<br>TE:<br>D TAXI RANK IN PORT SHEPSTONE PROCEED ALONG RY<br>O WOOLY STREET AND TURN LEFT INTO CONNOR STREI<br>TURN RIGHT INTO N2 NORTH PROCEED AND TURN LEFT I<br>O APPROVED TAXI RANK AT UMZINTO.<br>D TAXI RANK INTO UMZINTO TURN LEFT INTO UMZINTO M<br>D AND PASS EFAFA, MTHWALUME, HIBBERDENE, PROCE  | DER STRE<br>ET AND TU<br>SEZELA R<br>MAIN ROAI   | ET TURN LEFT INTO DENIS SHEPSTONE STREET, PROCEED AND<br>IRN RIGHT INTO AIKEN STREET, PROCEED TURN LEFT INTO R102,<br>OAD, PROCEED ALONG, PASS EMALANGENI, PROCEED STRAIGHT<br>D, PROCEED ALONG INTO SEZELA ROAD, TURN RIGHT INTO N2<br>G R102 TURN RIGHT INTO AIKEN STREET AND TURN LEFT INTO<br>HEPSTONE STREET TURN RIGHT INTO RYDER STREET STRAIGHT   |
| 12.5 | KZPRERC28082C<br>FORWARD:<br>FROM APPROVE<br>QUALITY STREE<br>AT BHUKUZINI P<br>HOSPITAL PROC<br>RETURN:<br>FROM APPROVE<br>PROCEED AND P<br>LEFT INTO R620<br>N2, PROCEED, T<br>AND TURN LEFT                           | 2 - PORT SHEPSTONE TO LUSIKISIKI (NEW)<br>D TAXI RANK PORT SHEPSTONE ALONG RYDER STREET<br>I, PROCEED TURN RIGHT INTO OSCAR NERO STREET AN<br>ROCEED AND APSS AT NHLEZI, FLAGSTAFF, PLANGWENI<br>EED, TURN LEFT INTO APPROVED TAXI RANK LUSIKISIKI<br>D TAXI RANK LUSIKISIKI TURN LEFT INTO R61 NO PICK UI<br>PASS AT REBOUDT, LUKHOLO, PELEPELE, SEAVIEW, POR<br>PASS MARGATE, PASS SHELLY BEACH TURN LEFT INTO   | ID TURN L<br>, NKONZO<br>P ON THE<br>T EDWAR<br>R103 IZO<br>QUALITY<br>SHEPSTO                                 | THT INTO NELSON MANDELA DRIVE, PROCEED TURN LEFT INTO<br>EFT N2, PROCEED ALONG R61 NO PICK UP ON THE ROAD, PASS<br>, MAGWAMBU, PHAMATHOU, THANDATHO, SAINT ELIZABETH<br>ROAD, PROCEED ALONG R61 NO PICK UP AT FLAGSTAFF, BIZANA,<br>D, TONGASI, SOUTH BROOM TURN RIGHT INTO ALFODAVE TURN<br>ISHA ROAD TURN RIGHT INTO R61 PROCEED AND TURN LEFT INTO<br>STREET, TURN RIGHT INTO NELSON MANDELA DRIVE, PROCEED<br>NE AND OFF-LOAD.  |
| 12.6 | KZPRERC280825<br>FORWARD:<br>FROM APPROVE<br>QUALITY STREE<br>TURN LEFT INTC<br>REDOUBT, PELE<br>RETURN:<br>FROM APPROVE<br>RANK LEFT INTC   | 11 - PORT SHEPSTONE TO BIZANA (NEW)<br>D TAXI RANK PORT SHEPSTONE INTO RYDER STREET TU<br>T AND RIGHT INTO NELSON MANDELA DRIVE, PROCEED<br>D N2, PROCEED AND TURN RIGHT INTO R61 NO PICK UP C<br>PELE, PROCEED ALONG R61 AND LEFT INTO APPROVED<br>D TAXI RANK BIZANA INTO R61 PROCEED ALONG R61 NC   | JRN RIGH<br>TURN LEF<br>JF PASSEN<br>TAXI RANI<br>PICKING<br>AND TURN  | UP PASSENGERS BEFORE REACHING PORT SHEPSTONE TAXI<br>LEFT INTO QUALITY STREET, PROCEED TURN RIGHT INTO  |



LGKZNG48-2023-MAR

REGION: ALL

FORWARD: FORWARD: FROM APPROVED TAXI RANK PORT SHEPSTONE INTO RYDER STREET TURN RIGHT INTO NELSON MANDELA DRIVE, PROCEED TURN RIGHT INTO N2 AND DROCFTD AL DRIVE NO BASSENICEDS, TUBN RIGHT INTO DES DROCFED AND PASS AT MRIZWENI HOSPITAL, PASS AT RIETVI EI

|      | AND PROCEED ALONG, NO PICKING UP PASSENGERS, TURN RIGHT INTO RS6, PROCEED AND PASS AT MBIZWENI HOSPITAL, PASS AT RIETVLEI<br>PROCEED TO APPROVED TAXI RANK UMZIMKHULU AND OFF-LOAD PASSENGERS.<br>RETURN:<br>FROM APPROVED TAXI RANK UMZIMKHULU TURN INTO R56 PROCEED ALONG R56 TURN LEFT INTO N2, PROCEED PASS HARDING, PROCEED PASS<br>IZINGOLWENI, MURCHISON, BHOBHOYI, MARBURG, PROCEED AND TURN LEFT INTO NELSON MANDELA DRIVE TURN LEFT INTO RYDER STREET AND   |
|------|---|
|      | INTO APPROVED TAXI RANK PORT SHEPSTONE NO PICKING UP OF PASSENGERS ON THE ROUTE TO PORT SHEPSTONE.  |
| 12.8 | KZPRERC2808398 - PORT SHEPSTONE TO KOSTAD (NEW)<br>FORWARD:<br>FROM APPROVED TAXI RANK PORT SHEPSTONE INTO RYDER STREET TURN RIGHT INTO NELSON MANDELA DRIVE PROCEED, TURN RIGHT N2 NO<br>PICK UP ON N2, PROCEED AND TURN INTO R56 PROCEED AND JOIN KOKSTAD MAIN ROAD RIGHT INTO HOPE STREET, PROCEED TURN RIGHT INTO<br>APPROVED TAXI RANK KOKSTAD AND OFF-LOAD PASSENGERS.<br>RETURN:<br>FROM APPROVED TAXI RANK KOKSTAD LEFT INTO HOPE STREET LEFT INTO MAIN ROAD JOIN R56 NO PICK UP ON THE ROAD TURN LEFT INTO N2. |

FROM APPROVED TAXI RANK KOKSTAD LEFT INTO HOPE STREET LEFT INTO MAIN ROAD JOIN R56 NO PICK UP ON THE ROAD TURN LEFT INTO N PROCEED PASS MURCHISON, BHOBHOYI, MARBURG TURN LEFT INTO NELSON MANDELA DRIVE, TURN LEFT INTO RYDER STREET AND INTO APPROVED TAXI RANK PORT SHEPSTONE AND OFF-LOAD PASSENGERS.

|                 |   | transport<br>Department:<br>Transport<br>Province of KwaZulu-Natal  |                   | GAZETTE<br>LGKZNG48-2023-MAR<br>REGION: ALL  |
|-----------------|---|---|-------------------|--|
| 1)              | Application Nur                                       | nber: APP0150736  | 2)                | Gazette Number: LGKZNG48-2023-MAR  |
| 3)              | Applicant: S DL<br>ID NO. 96123107<br>Association: NO |   | 4)                | Applicant Address:<br>P.O BOX 436<br>NQUTHU<br>3135  |
| 5)              | Existing Licence<br>ID NO. NOT APP                    | • Holder: NOT APPLICABLE<br>PLICABLE  | 6)                | Existing Licence Holder Address:<br>NOT APPLICABLE   |
| 7)<br>9)<br>11) | Type of applicat<br>Vehicle Type: M<br>Region: UMZIN  |   | 8)<br>10)         | <b>Operating Licence Number:</b> NOTAVAILABLE<br>1 X 14 (SEATED) + 0 (STANDING)                                    |
| ,<br>12.1       | 2207GY2207BP1   | 0047658 - NQUTHU TO DUNDEE  |                   |  |
|                 |   |   |                   | IREET, RIGHT INTO SMITH STREET INTO DUNDEE TAXI RANK AND   |
| 12.2            | 2207GY2207GY0<br>FROM NQUTHU                          | UTHU ALONG THE FORWARD ROUTE IN REVER<br>10047664 - NQUTU TO QHUDENI<br>TAXI RANK INTO AND ALONG R68 AND AND TU<br>WARD ROUTE IN REVERSE. |                   | /3 TO P32 KWABALOYI QHUDENI AND RETURN TO NQUTHU WITH  |
| 12.3            |   | 0047665 - SIBONGILE TO NQUTU<br>E ALONG L1993 INTO R68 AND PROCEED INTO   | NQUTHU TAXI RANK  | AND RETURN.  |
| 2.4             | 2207GY2207GY0   | 0047666 - MABULULWANE TO NQUTU<br>WANE SUB TAXI RANK INTO AND ALONG D1297   |                   |  |
| 12.5            | 2207GY2207GY0   | 0047672 - ZICOLE TO NQUTU<br>THA TRADING STORE INTO AND ALONG D1347,I   |                   | D PROCEED TO NQUTHU TAXI RANK AND RETURN ALONG THE   |
| 2.6             |   |   | NTO R68 AND PROCI | EED TO NQUTHU TAXI RANK AND RETURN ALONG THE FORWARD   |
| 12.7            |   | 10047674 - SILUTSHANA TO NQUTU<br>ANA SUB RANK INTO AND ALONG R68 TO NOLIT  | HU TAXI RANK AND  | RETURN ALONG THE FORWARD ROUTE IN RESERVE  |
| 2.8             | 2207GY2207GY0   | 0047675 - HLATHI DAM TO NQUTU   |                   | RETURN ALONG THE FORWARD ROUTE IN RESERVE.   |
| 12.9            | 2207GY2207GY0<br>FROM ISANDLW                         | 0047676 - ISANDLWANA TO NQUTHU  |                   | ROCEED TO NQUTHU TAXI RANK AND RETURN ALONG THE  |
| 12.10           |   |   | NTO R68 AND PROC  | EED TO NOUTHU TAXI RANK AND RETURN ALONG THE FORWARD   |
| 12.11           |   | 0050375 - MABULULWANE TO NQUTU<br>WANE SUB TAXI RANK INTO AND ALONG D1297   | INTO R68 AND PRO  | CEED TO NOUTHU TAXI RANK AND RETURN  |
| 12.12           | 2207GY2207GY0   | 0050409 - HLAZAKAZI TO NQUTHO<br>ZI SUB TAXI RANK INTO AND ALONG D1362, INT   |                   |  |
| 12.13           | 2207GY2207GY0   | 0050410 - MBOKODWENI TO NQUTU<br>WE TO NQUTHU INTO AND ALONG L1992, INTO  |                   |  |
| 2.14            | 2207GY2207GY0   | 10050411 - GRACE SUB TO NQUTU<br>UB RANK INTO AND ALONG P53 TO NQUTHU TA  |                   |  |
| 2.15            | 2207GY2207GY0   | 0050412 - GRACE SUB TO NZIMANDE   |                   |  |
| 12.16           | 2207GY2207GY0   | UB RANK, INTO AND ALONG P54, INTO R34, RIG<br>10050413 - GRACE SUB TO NZIMANDE  |                   |  |
| 12.17           | 2207GY2207GY0   | UB RANK, INTO AND ALONG P54, INTO R34, RIG<br>0050414 - GRACE SUB TO MONDLO<br>UB RANK TO MONDLO ALONG P411 AND RETUF                     |                   | TRUGED TO NZIMANDE MINE AND RETURN.  |
| 12.18           | FROM GRACE S  | 0050415 - GRACE SUB TO DUNDEE<br>UB RANK TO DUNDEE, INTO AND ALONG P54, L<br>HE DUNDEE TAXI RANK AND RETURN.                              | EFT INTO AND ALON | IG P34-2, INTO P33 INTO VICTORIA STREET, RIGHT INTO SMITH  |
| 12.19           |   |   |                   | DNG P34-2, INTO KERK -CHURCH STREET, TO THE VRYHEID TAXI   |
| 12.20           |   | 0050418 - GRACE SUB TO UTRECHT<br>UB TAXI RANK, INTO AND ALONG P54, INTO R34  | (P41), AND PROCE  | ED TO UTRECHT, LEFT INTO UTRECHT TAXI RANK AND RETURN.   |
| 12.21           | 2207GY2207J510<br>FROM NQUTHU                         | 0047659 - NQUTU TO NONDWENI   |                   | ND RETURN ALONG THE FORWARD ROUTE IN REVERSE.(PICKING  |
| 12.22           | FROM NQUTHU   | 0047669 - NQUTHU TO EMONDLO<br>TO EMONDLO TAXI RANK ALONG P54,TURN OF<br>TURN ALONG THE FORWARD ROUTE IN REVER                            |                   | DSSING WHICH BECOMES R9 PICKING UP AND DROPPING OFF EN   |
| 12.23           | FROM NONDWE<br>R34 AND PROCE                          |   |                   | NDLO - VRYHEID ROAD CROSSING WHICH IS R17, TURN LEFT INTO<br>IND TURN LEFT INTO VRYHEID TAXI RANK AND RETURN ALONG |

|      |  | <b>transport</b> Department: Transport Province of KwaZulu-Natal |     | GAZETTE<br>LGKZNG48-2023-MAR<br>REGION: ALL             |
|------|--|--|-----|---|
| 1)   | Application Nun  | nber: APP0150801   | 2)  | Gazette Number: LGKZNG48-2023-MAR                       |
| 3)   | Applicant: GR T<br>ID NO. 87070405<br>Association: KL  |  | 4)  | Applicant Address:<br>P.O BOX 3104<br>LADYSMITH<br>3370 |
| 5)   | Existing Licence<br>ID NO. NOT APF   | e Holder: NOT APPLICABLE<br>LICABLE                              | 6)  | Existing Licence Holder Address:<br>NOT APPLICABLE      |
| 7)   | Type of applicat   | ion: NEW OPERATING LICENCE                                       | 8)  | Operating Licence Number: NOTAVAILABLE                  |
| 9)   | Vehicle Type: M  | INIBUS   | 10) | 1 X 15 (SEATED) + 0 (STANDING)                          |
| 11)  | Region: UTHUK  | ELA  |     |   |
| 12.1 | 2202DH2202DH00052785 - ST.CHADS TO LADYSMITH/LYELL STREET TAXI RANK<br>INBOUND:<br>FROM ST CHADS BUS TERMINUS,ALONG ST.CHADS ROAD TURN LEFT INTO HELPMEKAAR ROAD TO DANSKRAAL LOAD AND OFFLOAD ALONG<br>HELPMEKAAR ROAD TURN LEFT INTO NEWCASTLE ROAD ALONG NEWCASTLE ROAD TURN LEFT INTO THOMPSON ROAD,ALONG THOMPSON ROAD<br>INTO ILLING ROAD LOAD AND OFFLOAD,ALONG ILLING ROAD TURN RIGHT INTO ALFRED STREET ALONG ALFRED STREET TURN LEFT INTO<br>CRAWSHAW ROAD INTO LYELL STREET ALONG LYELL STREET TURN LEFT INTO LYELL STREET TAXI RANK.<br>OUTBOUND:<br>FROM LYELL STREET TAXI RANK,TURN LEFT INTO QUEEN STREET ALONG QUEEN STREET TURN RIGHT INTO LYELL STREET,ALONG LYELL STREET<br>INTO CRAWSHAW ROAD INTO NEWCASTLE ROAD,ALONG NEWCASTLE ROAD TURN RIGHT INTO HELPMEKAAR ROAD ALONG HELPMEKAAR ROAD<br>TURN RIGHT INTO ST.CHADS ROAD OFFLOAD AND LOAD INTO ST.CHADS BUS TERMINUS. |  |     |   |

| Į    |  | ransport<br>epartment:<br>ransport<br>rovince of KwaZulu-Natal  |   | <b>GAZETTE</b><br>LGKZNG48-2023-MAR<br>REGION: ALL  |
|------|--|---|---|---|
| 1)   | Application Numbe  | r: APP0150859   | 2)  | Gazette Number: LGKZNG48-2023-MAR   |
| 3)   | Applicant: B ZITHU<br>ID NO. 97112959350<br>Association: ZAMO  |   | 4)  | Applicant Address:<br>P.O BOX 12855<br>MBAYIMBAYI<br>MURCHISON<br>4250  |
| 5)   | Existing Licence Ho<br>ID NO. NOT APPLIC   | older: NOT APPLICABLE<br>ABLE   | 6)  | Existing Licence Holder Address:<br>NOT APPLICABLE  |
| 7)   | Type of application  | NEW OPERATING LICENCE   | 8)  | Operating Licence Number: NOTAVAILABLE  |
| 9)   | Vehicle Type: MINIE  | BUS   | 10)   | 1 X 15 (SEATED) + 0 (STANDING)  |
| 11)  | Region: UGU-OGW  |   |   |   |
| 12.1 | FORWARD ROUTE:<br>FROM APPROVED T<br>INTO REYNOLDS ST<br>PROCEED ALONG R<br>AMANZIMTOTI AND<br>AT ISIPINGO, REUNI<br>ALONG M4 AND CRC<br>RANK 614 ON BROC<br>RETURN ROUTE:<br>FROM APPROVED T<br>STREET AND TURN<br>ALONG N2 PASS UM<br>STREET LEFT INTO | REET PROCCED AND TURN LEFT INTO CONNER STRE<br>102 AFTER MHLUNGWA BRIDGE TURN RIGHT TO JOIN<br>TURN LEFT INTO M4, PROCEED ALONG N2 AND TURN I<br>ON, MEGA CITY, WEMA AND PROCEED ALONG ANF TU<br>SS SMITH (ANTON LEMBEDE STREET), CROSS WEST<br>K STREET OFF-LOAD PASSENGERS.<br>AXI RANK 61A BROOK STREET PROCEED AND JOIN WI<br>RIGHT INTO SMITH STREET (ANTON LEMBEDE) PROCE<br>THWALUME, PROCEED TURN LEFT INTO R102, PROCE | ET, PROC<br>N2, PROC<br>LEFT INTC<br>RN RIGHT<br>STREET (<br>EST STRE<br>ED TURN<br>ED PASS<br>IREET TU | T TURN LEFT INTO DENIS SHEPSTONE STREET AND TURN RIGHT<br>CEED ALONG AND PASS SCOTTBURGH, PASS UMKOMAAS, PASS<br>O M4 OR TURN LEFT INTO JOINER ROAD, PROCEED AND OFF-LOAD<br>T INTO HIMALAYA ROAD AND TURN LEFT JOIN M4 PROCEED<br>(DR PIXLEY KASEME) AND DIN BROOK STREET, PROCEED TO<br>EET (DR PIXLEY KASEME) AND PROCEED AND JOIN VEST JOIN<br>LEFT TO M4 SOUTH PROCEED AND JOIN V2 SOUTH, PROCEED<br>HIBBERDENE PROCEED AND R102 TURN RIGHT INTO BROAD<br>N LEFT INTO DENIS SHEPSTONE TURN RIGHT INTO AIKEN<br>JRN LEFT INTO DENIS SHEPSTONE TURN RIGHT INTO RYDER<br>N THE ROAD BEFORE DESTINATION. |
| 12.2 | KZPRERC2808055 -   | PORT SHEPSTONE TO UMTATA  |   |   |
|      | IZINGOLWENI, HARI<br>RIGHT INTO UMTATA<br>RETURN:<br>FROM APPROVED T<br>TSOLO, QUMBU, MT   | A TAXI RANK.<br>AXI RANK IN UMTATA TURN LEFT INTO MADEIRA STRE  | QUMBU, "<br>ET TURN<br>TON, BOB   | TSOLO, MT FRERE PROCEED TO UMTATA INTO MADEIRA STREET<br>I RIGHT INTO N2 PROCEED ALONG N2 PASS MOUNT FRERE,<br>BOYI AND PROCEED, TURN LETT INTO MANDELA DRIVE, PROCEED  |
| 12.3 | FORWARD ROUTE:<br>FROM APPROVED T<br>INTO REYNOLDS ST<br>INTO N2 PROCEED /<br>VOSLOORUS, PROC<br>RETURN:<br>FROM APPROVED T<br>N3 AND TURN RIGHT<br>TURN RIGHT INTO A  | REET, TURN LEFT INTO CONNOR STREET TURN RIGH<br>AND TURN LEFT INTO R603, PROCEED AND TURN RIGH<br>EED INTO HARROW ROAD, ANDERSON STREET TO W/<br>AXI RANK IN WANDERERS STREET TAXI RANK IN JOHA<br>I INTO R603 TO UMBUMBULU TURN RIGHT INTO N2, PF  | T INTO AIH<br>IT INTO N<br>ANDERER<br>ANNESBU<br>ROCCED A<br>IT INTO R                                  | IRG PROCEED TO N3, PROCEED TO PIETERMARITZBURG ALONG<br>ALONG AND TURN LEFT INTO R102 PASS HIBBERDENE, PROCEED<br>REYNOLDS STREET LEFT INTO DENIS SHEPSTONE STREET RIGHT  |
| 12.4 | FORWARD ROUTE:<br>FROM APPROVED T<br>TURN RIGHT INTO V<br>PROCEED AND TUR<br>TURN RIGHT INTO A<br>RETURN:<br>FROM APPROVED T<br>SOUTH PROCEED A<br>CONNOR STREET A   | VOOLY STREET AND TURN LEFT INTO CONNOR STREE<br>N RIGHT INTO N2 NORTH PROCEED AND TURN LEFT IS<br>PPROVED TAXI RANK AT UMZINTO.<br>AXI RANK INTO UMZINTO TURN LEFT INTO UMZINTO M<br>ND PASS EFAFA, MTHWALUME, HIBBERDENE, PROCEE   | T AND TU<br>SEZELA R<br>AIN ROAL  | EET TURN LEFT INTO DENIS SHEPSTONE STREET, PROCEED AND<br>JRN RIGHT INTO AIKEN STREET, PROCEED TURN LEFT INTO R102,<br>IOAD, PROCEED ALONG, PASS EMALANGENI, PROCEED STRAIGHT<br>D, PROCEED ALONG INTO SEZELA ROAD, TURN RIGHT INTO N2<br>G R102 TURN RIGHT INTO AIKEN STREET AND TURN LEFT INTO<br>HEPSTONE STREET TURN RIGHT INTO RYDER STREET STRAIGHT   |
| 12.5 | KZPRERC2808202 -   | PORT SHEPSTONE TO LUSIKISIKI (NEW)  |   |   |
|      | QUALITY STREET, P<br>AT BHUKUZINI PROC<br>HOSPITAL PROCEEI<br>RETURN:<br>FROM APPROVED T<br>PROCEED AND PAS<br>LEFT INTO R620, PA<br>N2, PROCEED, TURI<br>AND TURN LEFT INT  | ROCEED TURN RIGHT INTO OSCAR NERO STREET ANI<br>SEED AND APSS AT NHLEZI, FLAGSTAFF, PLANGWENI,<br>D, TURN LEFT INTO APPROVED TAXI RANK LUSIKISIKI.<br>AXI RANK LUSIKISIKI TURN LEFT INTO R61 NO PICK UP<br>S AT REBOUDT, LUKHOLO, PELEPELE, SEAVIEW, PORT<br>SS MARGATE, PASS SHELLY BEACH TURN LEFT INTO I   | D TURN L<br>NKONZO<br>P ON THE<br>F EDWARI<br>R103 IZOT<br>QUALITY<br>SHEPSTO                           | SHT INTO NELSON MANDELA DRIVE, PROCEED TURN LEFT INTO<br>LEFT N2, PROCEED ALONG R61 NO PICK UP ON THE ROAD, PASS<br>MAGWAMBU, PHAMATHOU, THANDATHO, SAINT ELIZABETH<br>ROAD, PROCEED ALONG R61 NO PICK UP AT FLAGSTAFF, BIZANA,<br>D, TONGASI, SOUTH BROOM TURN RIGHT INTO ALFODAVE TURN<br>TSHA ROAD TURN RIGHT INTO R61 PROCEED AND TURN LEFT INTO<br>STREET, TURN RIGHT INTO NELSON MANDELA DRIVE, PROCEED<br>DNE AND OFF-LOAD.  |
| 12.6 | FORWARD:<br>FROM APPROVED T<br>QUALITY STREET AI<br>TURN LEFT INTO N2<br>REDOUBT, PELEPEL<br>RETURN:<br>FROM APPROVED T<br>RANK LEFT INTO N2   | ND RIGHT INTO NELSON MANDELA DRIVE, PROCEED T<br>, PROCEED AND TURN RIGHT INTO R61 NO PICK UP OI<br>,E, PROCEED ALONG R61 AND LEFT INTO APPROVED 1<br>AXI RANK BIZANA INTO R61 PROCEED ALONG R61 NO   | URN LEF<br>PASSEN<br>TAXI RANI<br>PICKING<br>ND TURN  | UP PASSENGERS BEFORE REACHING PORT SHEPSTONE TAXI<br>I LEFT INTO QUALITY STREET, PROCEED TURN RIGHT INTO  |



LGKZNG48-2023-MAR

**REGION: ALL** 

|  | FORWARD:<br>FROM APPROVED TAXI RANK PORT SHEPSTONE INTO RYDER STREET TURN RIGHT INTO NELSON MANDELA DRIVE, PROCEED TURN RIGHT INTO N2<br>AND PROCEED ALONG, NO PICKING UP PASSENGERS, TURN RIGHT INTO R56, PROCEED AND PASS AT MBIZWENI HOSPITAL, PASS AT RIETVLEI<br>PROCEED TO APPROVED TAXI RANK UMZIMKHULU AND OFF-LOAD PASSENGERS.<br>RETURN:  |  |
|--|---|--|
|  | FROM APPROVED TAXI RANK UMZIMKHULU TURN INTO R56 PROCEED ALONG R56 TURN LEFT INTO N2, PROCEED PASS HARDING, PROCEED PASS<br>IZINGOLWENI, MURCHISON, BHOBHOYI, MARBURG, PROCEED AND TURN LEFT INTO NELSON MANDELA DRIVE TURN LEFT INTO RYDER STREET AND<br>INTO APPROVED TAXI RANK PORT SHEPSTONE NO PICKING UP OF PASSENGERS ON THE ROUTE TO PORT SHEPSTONE.  |  |
|  | KZPRERC2808398 - PORT SHEPSTONE TO KOSTAD (NEW)<br>FORWARD:<br>FROM APPROVED TAXI RANK PORT SHEPSTONE INTO RYDER STREET TURN RIGHT INTO NELSON MANDELA DRIVE PROCEED, TURN RIGHT N2 NO<br>PICK UP ON N2, PROCEED AND TURN INTO R56 PROCEED AND JOIN KOKSTAD MAIN ROAD RIGHT INTO HOPE STREET, PROCEED TURN RIGHT INTO<br>APPROVED TAXI RANK KOKSTAD AND OFF-LOAD PASSENGERS.<br>RETURN:<br>FROM APPROVED TAXI RANK KOKSTAD LEFT INTO HOPE STREET LEFT INTO MAIN ROAD JOIN R56 NO PICK UP ON THE ROAD TURN LEFT INTO N2. |  |
|  | APPROVED TAXI RANK NORSTAD LEFT INTO NOP STURE I LEFT INTO MAIN ROAD JOIN R56 NO FICK OF ON THE ROAD TORN LEFT INTO NZ,<br>PROCEED PASS MURCHISON, BHOBHOYI, MARBURG TURN LEFT INTO NELSON MANDELA DRIVE, TURN LEFT INTO RYDER STREET AND INTO<br>APPROVED TAXI RANK PORT SHEPSTONE AND OFF-LOAD PASSENGERS.  |  |

| 1         | 1                                  |   |                                       |   |  |
|-----------|------------------------------------|---|---------------------------------------|---|--|
|           |                                    | transport   |                                       | GAZETTE   |  |
| 9         |                                    | Department:   |                                       | LGKZNG48-2023-MAR   |  |
| Ę         |                                    | Transport<br><b>Province of KwaZulu-Natal</b>                                     |                                       | REGION: ALL   |  |
|           | Application Num                    | nber: APP0150869  | <u></u>                               | Gazette Number: LGKZNG48-2023-MAR   |  |
| 1)<br>3)  | Application Null                   |   | 2)<br>4)                              | Applicant Address:  |  |
| 3)        | ID NO. 98011760                    |   | 4)                                    | P.O BOX 533<br>UMZINTO<br>4200  |  |
| 5)        | Existing Licence<br>ID NO. NOT APP | e Holder: NOT APPLICABLE<br>'LICABLE  | 6)                                    | Existing Licence Holder Address:<br>NOT APPLICABLE  |  |
| 7)        |                                    | tion: NEW OPERATING LICENCE   | 8)                                    | Operating Licence Number: NOTAVAILABLE  |  |
| 9)<br>11) | Vehicle Type: M<br>Region: UGU-O   |   | 10)                                   | 1 X 15 (SEATED) + 0 (STANDING)  |  |
| 12.1      |                                    | 0056319 - UMZINTO TO QOLOQOLO   |                                       |   |  |
|           |                                    | ED TAXI RANK LOAD AND PROCEED WITH P197   |                                       |   |  |
| 12.2      |                                    | 0056323 - PORT SHEPSTONE TO QOLOQOLO  |                                       |   |  |
|           | FROM APPROVE                       | ED TAXI RANK LOAD AND PROCEED WITH R102   | PROCEED SPOFU R                       | OAD TO LELLAS DRIFT 5 TO QOLOQOLO LOCATION.   |  |
| 12.3      | 2206LS22066V10                     | 0056333 - NOMOYI TO UMZINTO   |                                       |   |  |
|           | FROM APPROVE                       | ED TAXI RANK LOAD AND PROCEED WITH D955   | TO LELLOS DRIFT 5                     | PROCEED WITH D955 TO HELLOS TO UMZINTO TAXI RANK.   |  |
| 12.4      | 2206LS2206LS00                     | 0056318 - EMADUNGENI TO DURBAN.   |                                       |   |  |
|           | TAXI RANK DRO                      | IP OFF ONLY PROCEED WITH P22 PROCEED WI<br>UGH JOYNER ROAD PROCEED WITH M35 DROP  | TH P23 ROAD VIA SO<br>OFF ONLY PROCEE | TH ROAD P75 PICK UP PROCEED WITH ROAD P197 VIA UMZINTO<br>COTBURGH DROP OFF ONLY PROCEED WITH N2 FREEWAY VIA<br>ED WITH M35 DROP OFF ONLY PROCEED WITH PROSPECTON ROAD<br>RBAN RANK DROP OFF AND LOAD BACK TO EMADUNGENI. |  |
| 12.5      | 2206LS2206LS00                     | 0056320 - DURBAN TO QOLOQOLO.   |                                       |   |  |
|           | LOCATION.                          |   | OCEED WITH N2 SOU                     | JTH AND PROCEED WITH P197 TO P75 AND QOLOQOLO GET TO  |  |
| 12.6      |                                    | 0056322 - TURTON TO QOLOQOLO.   |                                       |   |  |
| 12.7      |                                    | ED TAXI RANK LOAD AND PROCEED TO SPOFU<br>0056324 - DURBAN TO NOMOYI              | ROAD PROCEED WI                       | TH LELLOS DRIFT 5 TO QOLOQOLO LOCATION.   |  |
| 12.7      | FROM APPROVE                       |   |                                       | M4 PROCEED N2 SOUTH AND PROCEED WITH P197 TO P75 AND  |  |
| 12.8      | 2206LS2206LS00                     | 0056325 - DURBAN TO EMADUNGENI  |                                       |   |  |
|           |                                    | ED TAXI RANK LOAD AND PROCEED WITH M4 PI<br>ROAD TO MADUNGENI AREA.               | ROCEED WITH N2 SC                     | OUTH PROCEED WITH P197 TO P75 PROCEED WITH UMGAI ROAD   |  |
| 12.9      | 2206LS2206LS00                     | 0056328 - DADENI TO DURBAN  |                                       |   |  |
|           |                                    | ED TAXI RANK LOAD AND PROCEED WITH D955<br>RWICK AVENUE.                          | PROCEED LELLOS                        | DRIFT TO P75 PROCEED WITH N2 NORTH PROCEED WITH M4  |  |
| 12.10     | 2206LS2206LS00                     | 0056329 - HYMAN TO TURTON   |                                       |   |  |
|           | FROM APPROVE                       | ED TAXI LOAD PROCEED WITH LELLOS DRIFT 5  | PROCEEWD WITH S                       | POFU ROAD TO TURTON LOCATION.   |  |
| 12.11     | 2206LS2206LS00                     | 0056330 - LELLOS DRIFT TO TURTON  |                                       |   |  |
|           |                                    | ED TAXI RANK LOAD PROCEED WITH LELLOS D   | RIFT 5 TO SPOFU RC                    | DAD PROCEED TO TURTON LOCATION.   |  |
| 12.12     |                                    | 0056331 - LELLOS DRIFT TO DURBAN  |                                       |   |  |
| 15        | N2 FREEWAY P                       | ROCEED WITH M4 TO WARWICK TAXI RANK.  | IFT 5 PROCEED WITH                    | 1 D955 BHOBHWENI LOATION PROCEED TO R102 PROCEED WITH   |  |
| 12.13     |                                    | 0056332 - EMADUNGENI TO UMGOHA  |                                       |   |  |
| 12.14     |                                    | ED TAXI RANK LOAD AND PROCEED WITH MADU<br>0056326 - QOLOQOLO TO SCOTTBURGH       | UNGENI ROAD PROC                      | EED WITH P75 TO P197 PROCEED TO UMHOHA TAXI RANK.   |  |
| 12.14     |                                    |   |                                       | P197VIA UMZINTO PROCEED WITH P22 TO P23 TO SCOTTBURGH   |  |
|           | TAXI RANK.                         |   | UF PROUEED WITH H                     | 197 VIA GIVIZIINTO PROCEED WITH P22 TO P23 TO SCOTTBURGH  |  |
| 12.15     |                                    |   |                                       |   |  |
| 10.15     |                                    | ED TAXI TRANK LOAD PROCEED WITH P23 TO P  | 22 PROCEED WITH F                     | P197 TO P75 TO QOLOQOLO LOACTION.   |  |
| 12.16     |                                    |   |                                       |   |  |
| 12.17     |                                    | LO TAXI RANK PICK UP AND PROCEED WITH RO<br>10055993 - QOLOQOLO TO PORT SHEPSTONE | UAD P75 JOINING UN                    | IZINTO TAXI RANK DIRECT AND RETURN.   |  |
|           |                                    |   |                                       | PICK UP AND PROCEED WITH SPOFU ROAD PICK UP AND   |  |
|           |                                    | R102 DIRECT TO PORT SHEPSTONE RANK AND  |                                       |   |  |

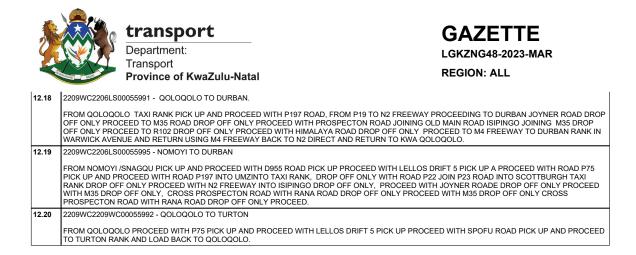
-

|       |  | <b>transport</b> Department: Transport Province of KwaZulu-Nata    | I   | GAZETTE<br>LGKZNG48-2023-MAR<br>REGION: ALL                                      |
|-------|--|--|---|--|
| 12.18 | 2209WC2206LS0                                    | 0055991 - QOLOQOLO TO DURBAN.                                      |   |  |
|       | OFF ONLY PROC<br>OFF ONLY PROC                   | CEED TO M35 ROAD DROP OFF ONLY<br>CEED TO R102 DROP OFF ONLY PROC  | D WITH P197 ROAD, FROM P19 TO N2 FREEWAY I<br>PROCEED WITH PROSPECTON ROAD JOINING OI<br>EED WITH HIMALAYA ROAD DROP OFF ONLY PR<br>Y BACK TO N2 DIRECT AND RETURN TO KWA QOI                 | LD MAIN ROAD ISIPINGO JOINING M35 DROP<br>ROCEED TO M4 FREEWAY TO DURBAN RANK IN |
| 12.19 | 2209WC2206LS0                                    | 0055995 - NOMOYI TO DURBAN   |   |  |
|       | PICK UP AND PR<br>RANK DROP OFI<br>WITH M35 DROP | ROCEED WITH ROAD P197 INTO UMZIN<br>F ONLY PROCEED WITH N2 FREEWAY | H D955 ROAD PICK UP PROCEED WITH LELLOS D<br>ITO TAXI RANK, DROP OFF ONLY WITH ROAD P2<br>INTO ISIPINGO DROP OFF ONLY, PROCEED WIT<br>OAD WITH RANA ROAD DROP OFF ONLY PROCEE<br>VLY PROCEED. | 2 JOIN P23 ROAD INTO SCOTTBURGH TAXI<br>H JOYNER ROADE DROP OFF ONLY PROCEED     |
| 12.20 | 2209WC2209WC                                     | 00055992 - QOLOQOLO TO TURTON                                      |   |  |
|       |  | LO PROCEED WITH P75 PICK UP AND<br>NK AND LOAD BACK TO QOLOQOLO.   | PROCEED WITH LELLOS DRIFT 5 PICK UP PROCE   | EED WITH SPOFU ROAD PICK UP AND PROCEED  |

| Constrained and a second a second and a second a seco  | 1     | \ <u>_</u> +4                                    |  |                                       |   |  |
|--|-------|--|--|---------------------------------------|---|--|
| Construction     C  | 3     |  | transport  |                                       | GAZETTE   |  |
| Province of KwaZulu-Natal         REGION: ALL           19         Application Number: APP0150877         2)         Gazette Number: LIGK2N648-2023-MAR           30         Application SHABANE         4)         Application SHABANE         4)           50         DIO 0.511022773485         Cascitte Number: LIGK2N648-2023-MAR         4)           51         Existing Licence Holder NOT APPLICABLE         6)         Existing Licence Holder Address:         1)           70         Type of application: NEW OPERATING LICENCE         9)         Operating Licence Note: NOTAVALABLE         6)         Existing Licence Note: NOTAVALABLE           10         11 X 15 (SERTED) = 0 (STANIDNS)         10)         1 X 15 (SERTED) = 0 (STANIDNS)           11         2009/02988-000819 - ULCATOR NM         10)         1 X 15 (SERTED) = 0 (STANIDNS)           12         2009/0298-000819 - ULCATOR NM         10         1 X 15 (SERTED) = 0 (STANIDNS)           12         2009/0298-000819 - ULCATOR NM         Application NM         10           124         2009/0298-000819 - NO AD PROCEED WITH ND AND PROCEED WITH ND AD PTO TO LELLAS DRIFT 5 TO GOLOGOLO LOCATON.           124         2008/0298-000819 - NO AD PROCEED WITH ND AD PROCEED WITH ND AD PTO TO LELLAS DRIFT 5 TO GOLOGOLO LOCATON.           124         2008/0298-000893 - EMAD PROCEED WITH ND AD PROCEED WITH ND AD PROCEED WITH ND AD PROCEED W   | Q     |  |  |                                       | LGKZNG48-2023-MAR   |  |
| <ol> <li>Application Number: APP0150877</li> <li>Applicant: NS SHABANE<br/>BJ NO. 87105274085</li> <li>Association: OCLOQUID TXI ASSOCIATION</li> <li>POBLICAT CARDERS: POBLICABLE</li> <li>POBLICAT CARDERS: POBLICABLE</li> <li>Existing Leconce Noter Address:<br/>NOT APPLICABLE</li> <li>Type of application: NEW OPERATING LICENCE</li> <li>Operating Leconce Noter Address:<br/>NOT APPLICABLE</li> <li>Type of application: NEW OPERATING LICENCE</li> <li>Operating Leconce Noter Address:<br/>NOT APPLICABLE</li> <li>Type of application: NEW OPERATING LICENCE</li> <li>Operating Leconce Noter Address:<br/>NOT APPLICABLE</li> <li>Type of application: NEW OPERATING LICENCE</li> <li>Operating Leconce Noter Address:<br/>NOT APPLICABLE</li> <li>Type of application: NEW OPERATING LICENCE</li> <li>Operating Leconce Noter Address:<br/>NOT APPLICABLE</li> <li>Type of application: NEW OPERATING LICENCE</li> <li>Operating Leconce Noter NOTAVILLABLE</li> <li>Type of application: NEW OPERATING LICENCE</li> <li>Operating Leconce Noter NOTAVILLABLE</li> <li>Type of application: NEW OPERATING LICENCE</li> <li>Operating Leconce Noter NOTAVILLABLE</li> <li>Type of application: NEW OPERATING LICENCE</li> <li>Operating Leconce Noter NOTAVILLABLE</li> <li>Type of application: NEW OPERATING NEW LOW ADD NEW OPECCEED WITH PIST TO QULOQOLO LOCATION.</li> <li>2012 2012 2015 10005931 - URLING TO QULOQOLO</li> <li>FROM APPROVED TAX RANK LOW AND PROCEED WITH PIST TO PIS AND PROCEED WITH PIST TO PROCEED WITH PIST TO PIS AND PIST VEW LINCENCE NEW PIST CONCED WITH PIST TO PISCED WITH NEW PROCEED WITH PIST TO PISCED WITH PIST TO PISCED WITH PIST TO PISCED WITH PIST TO PIS AND PISCEED WITH PIST TO PIS AND PISCEED WITH PIST TO PIS AND PIST TO PIS AND PISCEED WITH PIST TO PIS AND PISCEED WITH PIST TO PIS AND PISCEED WITH PIST TO PIST AND PISCEED WITH PIST TO PIS</li></ol>   | -     |  |  |                                       | REGION: ALL   |  |
| Applicant: NS SHABANE     Applicant Address:     Applicant Address:     Applicant Address:     Association: OCLOGOLO TAXI ASSOCIATION     Type of application: NEW OPERATING LICENCE     association: OCLOGOLO     Region: UGL/O-OGWIN     To OCLOGOLO     REGON APPROVED TAXI ASK LOAD AND PROCEED WITH P17 AND PROCEED WITH P175 TO OCLOGOLO LOCATION     REGON APPROVED TAXI ASK LOAD AND PROCEED WITH P178 TO OCLOGOLO LOCATION     TEOM APPROVED TAXI ASK LOAD AND PROCEED WITH P178 TO OCLOGOLO LOCATION     REGON APPROVED TAXI ASK LOAD AND PROCEED WITH P187 TO TAXI PROCEED WITH P175 TO OCLOGOLO LOCATION     TEOM APPROVED TAXI ASK LOAD AND PROCEED WITH P187 TO TAXI PROCEED WITH P187 TO OCLOGOLO LOCATION     TEOM APPROVED TAXI ASK LOAD AND PROCEED WITH P187 TO P190 KUP PROCEED WITH P085 TO HELLOS TO MAZINTO     TROM APPROVED TAXI ASK LOAD AND PROCEED WITH P187 TO P190 KUP PROCEED WITH P085 TO HELLOS TO MAZINTO TAXI PANK     2008.52008.5000063033 - NOMENT TO DURBAN     TROM APPROVED TAXI ASK LOAD AND PROCEED WITH P085 TO LELLOS DINFT S PROCEED WITH P080 FO OF FOR VIP ROCEED WITH P080 FO OF FOR VIP ROCEED WITH P080 FO OF FOR VIP ROCEED WITH P080 FOR OF COLOUR PROCEED WITH P187 TO P195 AND OCLOGOLO GET TO     LOCATION     TEOM APPROVE TAXI ASK LOAD AND PROCEED WITH M180 FOR OF COLOUR WITH P280 FOR OF COLOUR WITH  |       | Star   |  |                                       |   |  |
| D No. 8710025724085         PÖ BOX 11321           Association: OCLOCOLD TAXI ASSOCIATION         4200           3         Existing Licence Molder: NOT APPLICABLE         6)           4200         Existing Licence Molder: NOT APPLICABLE         6)           7)         Type of application: NEW OPERATING LICENCE         8)         Operating Licence Number: NOTAVAILABLE           9)         Vehicit Type of MURUE         10)         1 X 15 (SEATED) + 0 (STANDING)           110         Region: UCLU-ORWINI         10)         1 X 15 (SEATED) + 0 (STANDING)           121         22069/2208L510059333 - PORT SHEPSTORE TO OCLOQUO         FROM APPROVED TAXI RANK LOAD AND PROCEED WITH P197 AND PROCEED WITH P75 TO OCLOQUO LICEATION.           122         2208-22080-10059333 - MURUE NAME NAME ADA AND PROCEED WITH PROFED SPOFU ROAD TO LEILAS DRIFT S TO OCLOQUO LICEATION.           123         2208-22080-10059333 - MURUE NAME NAME NAME NAME NAME NAME NAME NAM  |       |  |  | ,                                     |   |  |
| S)         Existing Leence Holder Address:<br>NOT APPLICABLE         6)         Existing Leence Number: NOTAVAILABLE           7)         Type of application: NEW OPERATING LICENCE         8)         Operating Licence Number: NOTAVAILABLE           9)         Vehicle Type: MINIBUS         10)         1 X 15 (SEATED) + 0 (STANDING)           110         Region: UGU-OGWINI         10)         1 X 15 (SEATED) + 0 (STANDING)           121         22067/22061/0068333 - NORVIT OT 0 QLOQOLO         FROM APPROVED TAX RANE LOAD AND PROCEED WITH P197 AND PROCEED BYDFU ROAD TO LELLAS DRIFT 5 TO QULOQOLO LOCATION.           122         22067/22061/0068333 - NORVIT O UNZINTO         FROM APPROVED TAX RANE LOAD AND PROCEED WITH P197 AND PROCEED WITH P195 TO QULOQOLO LOCATION.           123         22081/S22060/10068333 - NORVIT TO UNZINTO         FROM APPROVED TAX RANE LOAD AND PROCEED WITH By PROCEED WITH DBS TO HELLOS TO UNZINTO TAXI RANK.           124         22081/S22060/10068333 - NORVIT TO UNZINTO         FROM APPROVED TAX RANE LOAD AND PROCEED WITH MORA ROAD PLOK UP PROCEED WITH MORA PROVE TO UNZINTO TAXI RANK.           124         22081/S22060/0068332 - NURRANT COAD PROCEED WITH MORA ROAD PLOK UP PROCEED WITH MAR ROAD PSOY OF ONLY PROCEED WITH MAR PROCEED WITH MAR ROAD PSOY OF ONLY PROCEED WITH MAR PROCEED  | 3)    | ID NO. 87100257                                  | 724085   | 4)                                    | PO BOX 11321<br>UMZINTO   |  |
| <ul> <li>9) Vohiole Type: MINIBUS</li> <li>1) TX 15 (SEATED) + 0 (STANDING)</li> <li>7) Region: UGU-OKININ</li> <li>7) 2001-7000</li> <li>7) 2001-70000</li></ul>   | 5)    |  |  | 6)                                    | Existing Licence Holder Address:  |  |
| <ul> <li>111 Region: UGU-OGWINI</li> <li>121 22066/22066 310069319 - UM2INTO TO QOLOQOLO</li> <li>122 P2067/22066 310059332 - PORT SHEPSTONE TO QOLOQOLO</li> <li>123 22067/22066 310059323 - PORT SHEPSTONE TO QOLOQOLO</li> <li>124 22067/22066 310059323 - PORT SHEPSTONE TO QOLOQOLO</li> <li>125 22067/22066 310059323 - PORT SHEPSTONE TO QOLOQOLO</li> <li>126 122067/22066 310059332 - PORT SHEPSTONE TO QOLOQOLO</li> <li>127 22065/22066 20005933 - EMADUAGENT TO DURBAN</li> <li>128 22066 22006 20005933 - EMADUAGENT TO DURBAN</li> <li>129 12206 22006 20005933 - EMADUAGENT TO DURBAN</li> <li>120 12206 22006 20005933 - EMADUAGENT TO DURBAN</li> <li>120 12206 22006 20005933 - EMADUAGENT TO DURBAN</li> <li>121 22066 22006 20005933 - EMADUAGENT TO DURBAN</li> <li>122 12206 22006 20005933 - EMADUAGENT TO DURBAN</li> <li>123 1206 22066 20005933 - EMADUAGENT TO DURBAN</li> <li>124 1206 22066 20005933 - EMADUAGENT TO DURBAN</li> <li>125 12206 22066 20005933 - EMADUAGENT TO DURBAN</li> <li>126 12206 22066 20005933 - EMADUAGENT TO DURBAN</li> <li>127 2206 22066 20005933 - EMADUAGENT TO DURBAN</li> <li>128 12206 22066 20005933 - EMADUAGENT TO DURBAN</li> <li>129 1206 2206 20005932 - DURBAN TO QOLOQOLO.</li> <li>120 1200 1200 120 120 120 120 120 120 12</li></ul>  | 7)    |  |  | 8)                                    |   |  |
| 12.1         22068/2208LS 10095319 - UM2INTO TO QOLOQOLO           FROM APPROVED TAXI RANK LOAD AND PROCEED WITH P197 AND PROCEED WITH P75 TO QOLOQOLO LOCATION.           12.2         22061/2208LS 1000533 - NOMY TO UM2INTO           12.3         2206LS208EV1006533 - NOMY TO UM2INTO           12.4         2206LS208EV1005533 - NURAW LOAD AND PROCEED WITH 0565 TO LELLOS DRIFT 5 PROCEED WITH 0555 TO HELLOS TO UM2INTO TAXI RANK.           12.4         2206LS208EV1005533 - NURAW LOAD AND PROCEED WITH 128 ROAD PICK UP PROCEED WITH ROAD P75 PICK UP PROCEED WITH ROAD P197 VIA UM2INTO TAXI RANK ROAD PICK UP PROCEED WITH MED PROCEED WITH ROAD P197 VIA UM2INTO TAXI RANK ROAD AND PROCEED WITH MED PROCEED WITH ROAD P75 PICK UP PROCEED WITH ROAD P197 VIA UM2INTO TAXI RANK ROAD AND PROCEED WITH MED ROAD P107 VIA WINCK AVENUE IN DUBBAN RANK DROP OFF AND LOAD BACK TO EMADUNGEN           12.5         2206LS208EV0005532 - DUBAN TO ROCEED WITH MA PROCEED WITH R2 SOUTH ROAD PROCEED WITH P197 TO P75 AND QOLOQOLO LOCATION.           12.6         2206LS208EV0005532 - DUBAN TO ROMOYI           12.7         2208LS208EV0005532 - DUBAN TO NOMOYI           12  |       |  |  | 10)                                   | 1 X 15 (SEATED) + 0 (STANDING)  |  |
| <ul> <li>FROM APPROVED TAXI RANK LOAD AND PROCEED WITH P197 AND PROCEED WITH P75 TO QOLQQOLO LOCATION.</li> <li>22067A2208L51056932 - PORT SHEPSTONE TO QOLQQOLO</li> <li>FROM APPROVED TAXI RANK LOAD AND PROCEED WITH R102 PROCEED SPOFU ROAD TO LELLAS DRIFT 5 TO QOLQQOLO LOCATION.</li> <li>2208L52208U50056933 - KOMOVI TO UMZINTO</li> <li>FROM APPROVED TAXI RANK LOAD AND PROCEED WITH R102 PROCEED SPOFU ROAD TO LELLAS DRIFT 5 TO QOLQQOLO LOCATION.</li> <li>2208L52208U50056931 - EMADUNGENI TO DURBAN.</li> <li>FROM APPROVED TAXI RANK LOAD AND PROCEED WITH UMGAI ROAD PICK UP PROCEED WITH R04D P75 PICK UP PROCEED WITH R04D P197 VIA UMZINTO TAXI RANK.</li> <li>2208L52208U50056320 - DURBAN TO QOLQQOLO.</li> <li>FROM APPROVED TAXI RANK LOAD AND PROCEED WITH MURGAI ROAD VIA SCOTBURGH DROP OFF ONLY PROCEED WITH WERE WAY VIA ONZ WITH P22 RPOCEED WITH WITH P22 RPOCEED WITH WITH WITH P197 TO P75 AND QOLQQOLO.</li> <li>FROM APPROVED TAXI RANK LOAD AND PROCEED WITH MA PROCEED WITH N2 SOUTH AND PROCEED WITH P197 TO P75 AND QOLQQOLO.</li> <li>FROM APPROVED TAXI RANK LOAD AND PROCEED WITH MA PROCEED WITH N2 SOUTH AND PROCEED WITH P197 TO P75 AND QOLQQOLO.</li> <li>FROM APPROVED TAXI RANK LOAD AND PROCEED WITH MA PROCEED WITH N2 SOUTH AND PROCEED WITH P197 TO P75 AND QOLQQOLO.</li> <li>FROM APPROVED TAXI RANK LOAD AND PROCEED TO SPOFU ROAD PROCEED WITH N2 SOUTH AND PROCEED WITH P197 TO P75 AND QOLQQOLO LOCATION.</li> <li>2206L52208L50005632 - UURBAN TO GMONOYO COCION.</li> <li>2206L52208L50005632 - UURBAN TO EMADUNGENI</li> <li>FROM APPROVED TAXI RANK LOAD AND PROCEED WITH M4 PROCEED WITH N2 SOUTH AND PROCEED WITH P197 TO P75 PROCEED WITH P197 TO P75</li></ul>  |       |  |  |                                       |   |  |
| <ul> <li>12.2 220F7A2206L\$10056323 - PORT SHEPSTONE TO QOLOQOLO</li> <li>FROM APPROVED TAXI RANK LOAD AND PROCEED WITH R102 PROCEED SPOFU ROAD TO LELLAS DRIFT 5 TO QOLOQOLO LOCATION.</li> <li>12.3 2206L\$2206L\$0056318 - EMADUNCENI TO UMZINTO</li> <li>FROM APPROVED TAXI RANK LOAD AND PROCEED WITH D55 TO LELLOS DRIFT S PROCEED WITH 955 TO HELLOS TO UMZINTO TAXI RANK.</li> <li>12.4 2206L\$2206L\$0056318 - EMADUNCENI TO DURBAN.</li> <li>FROM APPROVED TAXI RANK LOAD AND PROCEED WITH D55 TO LELLOS DRIFT S PROCEED WITH 955 TO HELLOS TO UMZINTO TAXI RANK.</li> <li>12.5 2206L\$2006S005031 - EMADUNCENI TO DURBAN.</li> <li>FROM APPROVED TAXI RANK LOAD AND PROCEED WITH 92 PROCEED WITH 952 RODOCED WITH 953 RODO FF OXI. Y PROCEED WITH 9147 YIA UMZINTO TAXI RANK DROP OFF OXI. Y PROCEED WITH 9147 YIA UMZINTO TAXI RANK DROP OFF OXI. Y PROCEED WITH 9147 YIA UMZINTO TAXI RANK DROP OFF OXI. Y PROCEED WITH 9147 YIA UMZINTO TAXI RANK DROP OFF OXI. Y PROCEED WITH 9147 YIA UMZINTO TAXI RANK DROP OFF OXI. Y PROCEED WITH 9147 YIA UMZINTO TAXI RANK DROP OFF OXI. Y PROCEED WITH 9147 YIA UMZINTO TAXI RANK DROP OFF OXI. Y PROCEED WITH 9147 YIA UMZINTO TAXI RANK DROP OFF OXI. Y PROCEED WITH 9147 YIA UMZINTO TAXI RANK DAD AND PROCEED WITH 91000000.</li> <li>FROM APPROVET TAXI RANK LOAD AND PROCEED TO SPOFU ROAD PROCEED WITH 912 SOUTH AND PROCEED WITH 9197 TO P75 AND QULQQULO GET TO LOCATION.</li> <li>12.6 2206L\$2006L\$0005632 - TURTON TO QULQQULO.</li> <li>FROM APPROVED TAXI RANK LOAD AND PROCEED N2 SOUTH AND PROCEED WITH MA PROCEED WITH 9197 TO P75 AND PPROCEED WITH 9197 TO P75 AND PPROCEED WITH 9197 TO P75 AND PPROCEED WITH 9197 TO P75 AND PPROVED TAXI RANK LOAD AND PROCEED N2 SOUTH AND PROCEED WITH 917 TO P75 PROCEED WITH 9107 TO P75 AND PPROCEED WITH 9105 DEST NOMOVI LOCATION.</li> <li>12.8 2206L\$200053033 - DURBAN TO EMADINGENI RAZA</li> <li>12.9 2206L\$200050332 - DURBAN TO MONOYI TO WITH 915 PROCEED WITH 915 TO P75 PROCEED WITH 9197 TO P75 AND PPROCEED WITH 9197 TO P75 AND PPROCEED WITH 9197 TO P75 AND PROCEED WITH 9197 TO P75 PROCEED WITH 9</li></ul>   | 12.1  |  |  |                                       |   |  |
| <ul> <li>FROM APPROVED TAXI RANK LOAD AND PROCEED WITH R102 PROCEED SPOFU ROAD TO LELLAS DRIFT 5 TO GOLOGOLO LOCATION.</li> <li>12.3 2206L52065/10055333 - NOMOYI TO UMZINTO</li> <li>12.4 2206L522065/10055333 - EMADUNGENI TO DURBAN.</li> <li>12.4 2206L52206L500055315 - EMADUNGENI TO DURBAN.</li> <li>12.4 2206L52206L500055315 - EMADUNGENI TO DURBAN.</li> <li>12.4 PEONLE MADUNGENI PICK UP PROCEED WITH UMGAI ROAD PICK UP PROCEED WITH ROAD P157 PICK UP PROCEED WITH ROAD P197 VIA LINXINTO<br/>TAXI RANK DROP OF CONLY PROCEED WITH P22 PROCEED WITH P23 ROAD VIA SOOTBURCH DROP OF CONLY PROCEED WITH PROSPECTON ROAD<br/>BACK TOX PROVED TAXI RANK LOAD AND PROCEED WITH M35 DROP OF CONLY PROCEED WITH PASSPECTON ROAD<br/>BACK TOX PRECEVER YREQUESED WITH M35 DROP OF CONLY PROCEED WITH M35 DROP OF CONLY PROCEED WITH PROSPECTON ROAD<br/>BACK TOX PRECEVER YREQUESED WITH M35 DROP OF CONLY PROCEED WITH M35 DROP OF CONLY PROCEED WITH PROSPECTON ROAD<br/>BACK TOX PRECEVER YREQUESED WITH M35 DROP OF CONLY PROCEED WITH M35 DROP OF CONLY PROCEED WITH PROSPECTON ROAD<br/>BACK TOX PROVE TAXI RANK LOAD AND PROCEED WITH M4 PROCEED WITH P197 TO P75 AND QOLOQOLO GET TO<br/>LOCATION.</li> <li>12.6 2206L5206D5302 - UURBAN TO QOLOQOLO.</li> <li>12.6 2206L5206D532 - UURBAN TO QOLOQOLO.</li> <li>12.7 2206L52206L50006532 - UURBAN TO NOMOVI</li> <li>12.7 2206L52206L50006532 - UURBAN TO NOMOVI</li> <li>12.7 2206L52206L50006532 - UURBAN TO NOMOVI LOCATION.</li> <li>12.8 2206L52006532 - UURBAN TO NOMOVI LOCATION.</li> <li>12.9 2206L5206L50005532 - UURBAN TO NOMOVI LOCATION.</li> <li>12.9 2206L5206L50005532 - UURBAN TO MADINGENI REPORCEED WITH M4 PROCEED WITH M4 PROCEED WITH M4 PROCEED WITH P197 TO P75 PROCEED WITH UNGAI ROAD<br/>PROCEED WITH LELLGS DRIFT TO DEMADUNGENI REPORCEED WITH M4 PROCEED WITH N2 SOUTH AND PROCEED WITH P197 TO P75 PROCEED WITH UMGAI ROAD<br/>PROVED TAXI RANK LOAD PROCEED WITH M4 PROCEED WITH N2 SOUTH P197 TO P75 PROCEED WITH M36 DURGAN REPORVED TAXI RANK LOAD PROCEED WITH M4 PROCEED WITH N2 SOUTH P197 TO P75 PR</li></ul>   | 12.2  |  |  | AND PROCEED WITH                      | I P75 TO QOLOQOLO LOCATION.   |  |
| <ul> <li>12.3 2206L522065/01095833 - NOMOYI TO UMZINTO</li> <li>FROM APPROVED TAXI RANK LOAD AND PROCEED WITH D955 TO LELLOS DRIFT 5 PROCEED WITH D955 TO HELLOS TO UMZINTO TAXI RANK.</li> <li>12.4 2206L52206L50059518 - EMADUNGENI TO DURBAN.</li> <li>FROM EMADUNGENI ICK UP PROCEED WITH IUMGAI ROAD PICK UP PROCEED WITH ROAD P75 PICK UP PROCEED WITH ROAD P157 VIA UMZINTO</li> <li>TAXI RANK DROP OFF ONLY PROCEED WITH IUMGAI ROAD PICK UP PROCEED WITH ROAD P75 PICK UP PROCEED WITH N2 PREEWAY VIA AD BACK TO EMADUNGENI IN THE PERFERVAY TO WARWICK AVENUE IN DURBAN RANK DROP OFF AND LOAD BACK TO EMADUNGENI.</li> <li>12.5 2206L52206L500595320 - DURBAN TO QOLOGOLO.</li> <li>FROM APPROVE TAXI RANK LOAD AND PROCEED WITH M4 PROCEED WITH N2 SOUTH AND PROCEED WITH P197 TO P75 AND QOLOQOLO GET TO LICCATON.</li> <li>12.6 2206L52206L500595322 - TURTO TO QOLOGOLO.</li> <li>FROM APPROVED TAXI RANK LOAD AND PROCEED TO SPOFU ROAD PROCEED WITH M2 PROCEED WITH P197 TO P75 AND QOLOQOLO LOCATION.</li> <li>12.7 2206L52206L50059532 - DURBAN TO QOLOQOLO.</li> <li>FROM APPROVED TAXI RANK LOAD AND PROCEED NOTH AND PROCEED WITH M2 PROCEED WITH M2 PROCEED WITH P197 TO P75 AND QOLOQOLO LOCATION.</li> <li>12.7 2206L52206L50059532 - DURBAN TO EMADINGENI</li> <li>FROM APPROVED TAXI RANK LOAD AND PROCEED WITH M4 PROCEED WITH M2 NORTH PROCEED WITH M3 AND AND PROCEED WITH M4 PROCEED WITH M2 SOUTH AND PROCEED WITH M3 PROCEED WITH M3 PROCEED WITH M3 PROCEED WITH M3 PROCEED WITH M4 PROCEED WITH M2 SOUTH AND PROCEED WITH M3 AND MARKA AND AND PROCEED WITH M4 PROCEED WITH M2 SOUTH PROCEED WITH M2 NORTH PROCEED WITH M4 DURBAN VARAWICK AVENUE.</li> <li>12.8 2206L5200L50059532 - DURBAN TO TURTON</li> <li>12.10 2206L52200L50059532 - DURBAN TO TURTON AREA.</li> <li>12.11 2206L52200L50059533 - HIMAN TO TURTON</li> <li>12.12 2206</li></ul>   | 12.2  |  |  |                                       |   |  |
| <ul> <li>FROM APPROVED TAXI RANK LOAD AND PROCEED WITH D955 TO LELLOS DRIFT 5 PROCEED WITH D955 TO HELLOS TO UMZINTO TAXI RANK.</li> <li>12.4 2208L52208L500056318 - ENADUNGENI TO DURBAN.</li> <li>FROM EMADUNGENI PICK UP PROCEED WITH 122 PROCEED WITH P22 RADA VIA SCOTEURCED BORD OFF ONLY PROCEED WITH ROAD P197 VIA UMZINTO TAXI RANK. DORD OF FOULY PROCEED WITH P22 PROCEED WITH P22 RADA VIA SCOTEURCED BORD OFF ONLY PROCEED WITH P22 RADA VIA SCOTEURCED BORD OFF ONLY PROCEED WITH P22 REVEWAY VIA BADA VIA SCOTEURCED BORD OFF ONLY PROCEED WITH P22 REVEWAY VIA BADA VIA SCOTEURCED BORD OFF ONLY PROCEED WITH P22 REVEWAY VIA BADA VIA SCOTEURCED BORD OFF ONLY PROCEED WITH P27 REVEWAY VIA UMZINTO TAXI RANK DROP OFF AND LOAD BACK TO EMADUNGENI.</li> <li>12.5 2208L5208L500058320 - DURBAN TO OLOQOLO.</li> <li>FROM APPROVE TAXI RANK LOAD AND PROCEED TO SPOFU ROAD PROCEED WITH N2 SOUTH AND PROCEED WITH P197 TO P75 AND QOLOQOLO GET TO LOCATION.</li> <li>12.6 2208L5208L500058322 - TURTON TO QOLOQOLO.</li> <li>FROM APPROVED TAXI RANK LOAD AND PROCEED TO SPOFU ROAD PROCEED WITH LELLOS DRIFT 5 TO 00LOQOLO LOCATION.</li> <li>12.7 2208L52208L50005832 - DURBAN TO NOMOYI</li> <li>FROM APPROVED TAXI RANK LOAD AND PROCEED NITH AND PROCEED WITH M4 PROCEED NITH ALBO PROCEED WITH P197 TO P75 AND PROCEED WITH P197 TO P75 RADD PROCEED WITH LEULOS DRIFT STO D805 TO NOMOYI LOCATION.</li> <li>12.8 2208L52208L50005832 - DURBAN TO EMADUNGENI</li> <li>FROM APPROVED TAXI RANK LOAD AND PROCEED WITH M4 PROCEED WITH N2 SOUTH P197 TO P75 PROCEED WITH UMGAI ROAD TO MADUNGENI AREA.</li> <li>12.0 2208L52208L50005832 - DURBAN TO BROCEED WITH M4 PROCEED WITH N2 SOUTH P197 TO P75 PROCEED WITH M4 DURBAN TO WARWICK AVENUE.</li> <li>12.10 2208L52208L50005832 - DURBAN TO BROCEED WITH M4 PROCEED LELLOS DRIFT TO P75 PROCEED WITH P197 TO P75 PROCEED WITH M4 DURBAN TO WARWICK AVENUE.</li> <li>12.10 2208L52208L50005833 - LELLOS DRIFT TO TURTON</li> <li>FROM APPROVED TAXI RANK LOAD AND PROCEED WITH M4 PROCEED LE</li></ul>   | 12 3  |  |  | PROCEED SPOFU R                       | DAD TO LELLAS DRIFT 5 TO QOLOQOLO LOCATION.   |  |
| <ul> <li>12.4 2206LS2206LS00056318 - EMADUNGEN TO DURBAN.</li> <li>FROM EMADUNGEN FICK UP PROCEED WITH UMGAI ROAD PICK UP PROCEED WITH ROAD P75 PICK UP PROCEED WITH ROAD P197 VIA UMZINTO<br/>TAXI RANK DROP OFF DOLLY PROCEED WITH P22 PROCEED WITH P23 ROAD VIA S COTBURGH DROP OFF ONLY PROCEED WITH PROSPECTON ROAD<br/>BACK TO BE RECEIVA PROCEED WITH WE FREEWAY TO WARWICK AVENUE IN DURBAN RANK DROP OFF AND LOAD BACK TO EMADUNGEN.</li> <li>12.6 12206LS2206LS00056320 - DURBAN TO QOLOQOLO.</li> <li>FROM APPROVE TAXI RANK LOAD AND PROCEED WITH M4 PROCEED WITH N2 SOUTH AND PROCEED WITH P197 TO P75 AND QOLOQOLO GET TO<br/>LOCATION.</li> <li>12.6 12206LS2206LS00056322 - DURBAN TO QOLOQOLO.</li> <li>FROM APPROVE TAXI RANK LOAD AND PROCEED TO SPOFU ROAD PROCEED WITH N2 SOUTH AND PROCEED WITH P197 TO P75 AND QOLOQOLO LOCATION.</li> <li>12.7 2206LS2206LS00056324 - DURBAN TO NOMOYI</li> <li>FROM APPROVED TAXI RANK LOAD AND PROCEED N2 SOUTH AND PROCEED WITH LELLOS DRIFT 5 TO QOLOQOLO LOCATION.</li> <li>12.8 2206LS2006LS00056324 - DURBAN TO NOMOYI</li> <li>FROM APPROVED TAXI RANK LOAD AND PROCEED N2 SOUTH AND PROCEED WITH M4 PROCEED N2 SOUTH AND PROCEED WITH P197 TO P75 AND<br/>PROCEED WITH LELDS DRIFT 51 O DEST TO MOSTI LOCATION.</li> <li>12.8 2206LS2006LS00056325 - DURBAN TO ENADUNDENI</li> <li>FROM APPROVED TAXI RANK LOAD AND PROCEED WITH M4 PROCEED WITH N2 SOUTH P197 TO P75 PROCEED WITH UMGAI ROAD<br/>TO MADUNGENI ROAD. AND ROCEED WITH M4 PROCEED WITH N2 SOUTH PROCEED WITH N2 NORTH P197 TO P75 PROCEED WITH UMGAI ROAD<br/>TO MADUNGENI ROAD. AND AND PROCEED WITH M4 PROCEED WITH N2 SOUTH P197 TO P75 PROCEED WITH M4 PROCEED WITH M4 PROCEED WITH M2 NORTH P197 TO P75 PROCEED WITH M4 M2 M04APROVED TAXI RANK LOAD AND PROCEED WITH M4 PROCEED WITH M2 SOUTH P197 TO P75 PROCEED WITH M4 M2 M04APROVED TAXI RANK LOAD AND PROCEED WITH M35 SPROCEED LELLOS DRIFT TO P75 PROCEED WITH N4 PROCEED WITH M4<br/>PROVED TAXI RANK LOAD AND AND PROCEED WITH M355 PROCEED WITH P197 TO P75 PROCEED WITH P197 TO P75 PROCEED WITH M4<br/>P104 A</li></ul>   |       |  |  |                                       |   |  |
| <ul> <li>TAXI RANK DROP OFF ONLY PROCEED WITH P32 PROCEED WITH P32 ROAD VIA SCOTBURGH DROP OFF ONLY PROCEED WITH NA FREEWAY VIA<br/>ISIPINOS UNTER ROAD PROCEED WITH M4 FREEWAY TO WARWICK AVENUE IN DURBAN RANK DROP OFF AND LOAD BACK TO EMADUNGEN.</li> <li>12.8 220612206120050320 - DURBAN TO GOLOQOLO.</li> <li>FROM APPROVE TAXI RANK LOAD AND PROCEED WITH M4 PROCEED WITH N2 SOUTH AND PROCEED WITH P197 TO P75 AND QOLOQOLO GET TO<br/>LOCATION.</li> <li>12.6 220612206120050322 - TURTON TO QOLOQOLO.</li> <li>FROM APPROVED TAXI RANK LOAD AND PROCEED TO SPOFU ROAD PROCEED WITH LELLOS DRIFT 5 TO QOLOQOLO LOCATION.</li> <li>12.7 2206122061200056324 - DURBAN TO NOMOYI</li> <li>FROM APPROVED TAXI RANK LOAD AND PROCEED N2 SOUTH AND PROCEED WITH M4 PROCEED N2 SOUTH AND PROCEED N2 SOUTH AND PROCEED N2 SOUTH AND PROCEED N2 SOUTH AND PROCEED WITH M4 PROCEED N2 SOUTH AND PROCEED WITH M4 PROCEED WITH M4 PROCEED WITH P197 TO P75 AND<br/>PROCEED WITH LELLOS DRIFT 5 TO D855 TO NOMOYLLOCATION.</li> <li>12.8 2206122061500056325 - DURBAN TO EMADUNGENI</li> <li>FROM APPROVED TAXI RANK LOAD AND PROCEED WITH M4 PROCEED WITH M4 PROCEED WITH P197 TO P75 PROCEED WITH UMGAI ROAD<br/>TO MADUNGENI ROAD TO MADUNISENI AREA.</li> <li>12.9 2206122001500056325 - DURBAN TO EMADUNGENI</li> <li>FROM APPROVED TAXI RANK LOAD AND PROCEED WITH M4 PROCEED WITH N2 SOUTH PROCEED WITH P197 TO P75 PROCEED WITH M4 DROCEED WITH M2 SOUTH PROCEED WITH P197 TO P75 PROCEED WITH M4 DURBAN TO WARWICK AVENUE.</li> <li>12.9 2206122001500056335 - HOLDA ND TO TURTON</li> <li>FROM APPROVED TAXI RANK LOAD AND PROCEED WITH M3 PSP PROCEED LELLOS DRIFT TO P75 PROCEED WITH M4 DROCEED WITH M4 PROCEED TO TURTON LOCATION.</li> <li>12.10 22061522061500056335 - HELLOS DRIFT TO TURTON</li> <li>FROM APPROVED TAXI RANK LOAD AND PROCEED WITH D355 PROCEED LELLOS DRIFT TO P75 PROCEED WITH M4<br/>DURBAN TO WARWICK AVENUE.</li> <li>12.12 22061522061500056333 - LELLOS DRIFT TO TURTON</li> <li>FROM APPROVED TAXI RANK LOAD PROCEED WITH LELLOS DRIFT 5 TO SPOFU ROAD PROCEED TO TURTON LOCATION.</li> <li>12.12 22061522</li></ul>   | 12.4  |  |  | TO LELLOS DRIFT 5                     | PROCEED WITT Dags TO TIELEOS TO UNIZINTO TAXI RAINK.  |  |
| <ul> <li>2208LS2208LS00056320 - DURBAN TO QOLOQOLO.</li> <li>FROM APPROVE TAXI RANK LOAD AND PROCEED WITH M4 PROCEED WITH N2 SOUTH AND PROCEED WITH P197 TO P75 AND QOLOQOLO GET TO LOCATION.</li> <li>2208LS2208LS00056322 - TURTON TO QOLOQOLO.</li> <li>FROM APPROVED TAXI RANK LOAD AND PROCEED TO SPOFU ROAD PROCEED WITH LELLOS DRIFT 5 TO QOLOQOLO LOCATION.</li> <li>2208LS2208LS00056324 - DURBAN TO NOMOYI</li> <li>FROM APPROVED TAXI RANK LOAD AND PROCEED X2 SOUTH AND PROCEED WITH M4 PROCEED N2 SOUTH AND PROCEED WITH P197 TO P75 AND PROCEED WITH LELLOS DRIFT 5 TO D55 TO NOMOYI LOCATION.</li> <li>2208LS208LS00056325 - DURBAN TO EMADURGENI EXCLUDINGENI ROAD TO ANDUNCENI ROAD TO ANDUNCENI ROAD TO ANDUNCENI NOAD TO ANDUNCENI NOAD TO ANDUNCENI NOAD TO ANDUNCENI NOAD TO ANDUNCENI AREA DADEN TO EMADUNGENI AREA DADEN TO UNARWICK AVENUE.</li> <li>PROM APPROVED TAXI RANK LOAD AND PROCEED WITH M4 PROCEED LELLOS DRIFT TO P75 PROCEED WITH N2 NORTH PROCEED WITH M4 DROCEED WITH N2 SOUTH PROCEED WITH N2 NORTH PROCEED WITH M4 PROCEED WITH N2 SOUTH PROCEED WITH N2 NORTH PROCEED WITH M4 DURBAN TO WARWICK AVENUE.</li> <li>PROM APPROVED TAXI RANK LOAD DADEN TO TURTON</li> <li>FROM APPROVED TAXI RANK LOAD PROCEED WITH D955 PROCEED LELLOS DRIFT TO P75 PROCEED WITH N2 NORTH PROCEED WITH M4 DURBAN TO WARWICK AVENUE.</li> <li>PROM APPROVED TAXI RANK LOAD PROCEED WITH LELLOS DRIFT 5 PROCEED WITH SPOFU ROAD TO TURTON LOCATION.</li> <li>PROM APPROVED TAXI RANK LOAD PROCEED WITH LELLOS DRIFT 5 PROCEED WITH SPOFU ROAD PROCEED TO TURTON LOCATION.</li> <li>PROM APPROVED TAXI RANK LOAD PROCEED WITH LELLOS DRIFT 5 PROCEED WITH P35 TO P197 PROCEED TO R102 PROCEED WITH N2 VORENA TO WARWICK TAXI RANK.</li> <li>PROM APPROVED TAXI RANK LOAD PROCEED WITH LELLOS DRIFT 5 PROCEED WITH P35 TO P197 PROCEED TO UMHOHA TAXI RANK.</li> <li>PROM APPROVED TAXI RANK LOAD PROCEED WITH MADURGENI ROAD PROCEED WITH P35 TO P197 PROCEED TO UMHOHA TAXI RANK.</li> <li>PROMEDEZZOBLS10065323 - EMADUNGENI TO UMGOHA&lt;</li></ul>  |       | TAXI RANK DRO                                    | P OFF ONLY PROCEED WITH P22 PROCEED WIT<br>JGH JOYNER ROAD PROCEED WITH M35 DROP | TH P23 ROAD VIA SC<br>OFF ONLY PROCEE | OTBURGH DROP OFF ONLY PROCEED WITH N2 FREEWAY VIA D WITH M35 DROP OFF ONLY PROCEED WITH PROSPECTON ROAD |  |
| LICCATION.           12.6         2206L52206L500056322 - TURTON TO QOLOQOLO.           FROM APPROVED TAXI RANK LOAD AND PROCEED TO SPOFU ROAD PROCEED WITH LELLOS DRIFT 5 TO QOLOQOLO LOCATION.           12.7         2206L52206L500056324 - DURBAN TO NOMOYI           FROM APPROVED TAXI RANK LOAD AN PROCEED N2 SOUTH AND PROCEED WITH M4 PROCEED N2 SOUTH AND PROCEED WITH P197 TO P75 AND PROCEED WITH LELLOS DRIFT 5 TO D955 TO NOMOYI LOCATION.           12.8         2206L52206L500056325 - DURBAN TO EMADUNGENI           FROM APPROVED TAXI RANK LOAD AND PROCEED WITH M4 PROCEED WITH N2 SOUTH PROCEED WITH P197 TO P75 PROCEED WITH UMGAI ROAD TO MADUNGENI RAEA.           12.9         2206L52206L500056325 - DADENI TO DURBAN           FROM APPROVED TAXI RANK LOAD AND PROCEED WITH D955 PROCEED LELLOS DRIFT TO P75 PROCEED WITH N2 NORTH PROCEED WITH M4 DURBAN TO WARWICK AVENUE.           12.0         2206L52206L500056329 - HYMAN TO TURTON           FROM APPROVED TAXI RANK LOAD PROCEED WITH LELLOS DRIFT 5 PROCEEWD WITH SPOFU ROAD TO TURTON LOCATION.           12.11         2206L52206L500056339 - LELLOS DRIFT TO TURTON           FROM APPROVED TAXI RANK LOAD PROCEED WITH LELLOS DRIFT 5 PROCEED WITH D955 BHOBHWENI LOATION PROCEED TO RIGO PROCEED WITH LELLOS DRIFT 5 PROCEED WITH D955 BHOBHWENI LOATION PROCEED TO RIGO PROCEED WITH N2 VARWICK TAXI RANK.           12.12         2206L52206L500056331 - LELLOS DRIFT TO DURBAN           FROM APPROVED TAXI RANK LOAD PROCEED WITH MADUNGENI ROAD PROCEED WITH P055 BHOBHWENI LOATION PROCEED TO RIGO PROCEED WITH N2 VARWICK TAXI RANK. <tr< th=""><th>12.5</th><td></td><td></td><td></td><th></th></tr<>   | 12.5  |  |  |                                       |   |  |
| <ul> <li>FROM APPROVED TAXI RANK LOAD AND PROCEED TO SPOFU ROAD PROCEED WITH LELLOS DRIFT 5 TO QOLOQOLO LOCATION.</li> <li>2206LS2206LS00056324 - DURBAN TO NOMOYI</li> <li>FROM APPROVED TAXI RANK LOAD AN PROCEED N2 SOUTH AND PROCEED WITH M4 PROCEED N2 SOUTH AND PROCEED WITH P197 TO P75 AND PROCEED WITH LELLOS DRIFT 5 TO D955 TO NOMOYI LOCATION.</li> <li>2206LS2206LS00056325 - DURBAN TO EMADUNGENI</li> <li>FROM APPROVED TAXI RANK LOAD AND PROCEED WITH M4 PROCEED WITH N2 SOUTH PROCEED WITH P197 TO P75 PROCEED WITH UMGAI ROAD TO MADUNGENI REA.</li> <li>2206LS2206LS00056325 - DURBAN TO EMADUNGENI AREA.</li> <li>2206LS2206LS00056329 - DAVIRANK LOAD AND PROCEED WITH M4 PROCEED LELLOS DRIFT TO P75 PROCEED WITH N2 NORTH PROCEED WITH M4 DURBAN TO WARWICK AVENUE.</li> <li>2206LS2206LS00056339 - HYMAN TO TURTON</li> <li>FROM APPROVED TAXI RANK LOAD AND PROCEED WITH D955 PROCEED LELLOS DRIFT TO P75 PROCEED WITH N2 NORTH PROCEED WITH M4 DURBAN TO WARWICK AVENUE.</li> <li>2206LS2206LS00056339 - HYMAN TO TURTON</li> <li>FROM APPROVED TAXI RANK LOAD PROCEED WITH LELLOS DRIFT 5 PROCEED WITH SPOFU ROAD TO TURTON LOCATION.</li> <li>12.10</li> <li>2206LS2206LS00056331 - LELLOS DRIFT TO TURTON</li> <li>FROM APPROVED TAXI RANK LOAD PROCEED WITH LELLOS DRIFT 5 TO SPOFU ROAD PROCEED TO TURTON LOCATION.</li> <li>12.12</li> <li>2206LS2206LS00056331 - LELLOS DRIFT TO TURTON</li> <li>FROM APPROVED TAXI RANK LOAD PROCEED WITH M4 DURBAN</li> <li>FROM APPROVED TAXI RANK AND PROCEED EITH LELLOS DRIFT 5 PROCEED WITH M2 D055 BHOBHWENI LOATION PROCEED TO R102 PROCEED WITH M7 VARREEWY PROCEED WITH M1 OWARWICK TAXI RANK.</li> <li>12.13</li> <li>2206LS2206LS00056332 - EMADUNGENI TO UMGOHA</li> <li>FROM APPROVED TAXI RANK LOAD AND PROCEED WITH MADUNGENI ROAD PROCEED WITH P75 TO P197 PROCEED TO UMHOHA TAXI RANK.</li> <li>12.14</li> <li>2206LS2206SH10056932 - QOLOQOLO TO SCOTTBURGH</li> <li>FROM APPROVED TAXI RANK LOAD PROCEED WITH M192 TO P25 TO P197 PROCE</li></ul>   |       |  | E TAXI RANK LOAD AND PROCEED WITH M4 PRO   | DCEED WITH N2 SOL                     | ITH AND PROCEED WITH P197 TO P75 AND QOLOQOLO GET TO  |  |
| <ul> <li>12.7 2206LS2206LS00056324 - DURBAN TO NOMOYI</li> <li>FROM APPROVED TAXI RANK LOAD AN PROCEED N2 SOUTH AND PROCEED WITH M4 PROCEED N2 SOUTH AND PROCEED WITH P197 TO P75 AND PROCEED WITH LELOS DRIFT 5 TO D955 TO NOMOYI LOCATION.</li> <li>12.8 2206LS2206LS00056325 - DURBAN TO EMADUNGENI</li> <li>FROM APPROVED TAXI RANK LOAD AND PROCEED WITH M4 PROCEED WITH N2 SOUTH PROCEED WITH P197 TO P75 PROCEED WITH UMGAI ROAD TO MADUNGENI ROAD TO MADUNGENI AREA.</li> <li>12.9 2206LS2206LS00056328 - DADENI TO DURBAN</li> <li>FROM APPROVED TAXI RANK LOAD AND PROCEED WITH D955 PROCEED LELLOS DRIFT TO P75 PROCEED WITH N2 NORTH PROCEED WITH M4 DURBAN TO WARWICK AVENUE.</li> <li>12.10 2206LS2206LS00056329 - HYMAN TO TURTON</li> <li>FROM APPROVED TAXI RANK LOAD AND PROCEED WITH D955 PROCEED LELLOS DRIFT TO P75 PROCEED WITH N2 NORTH PROCEED WITH M4 DURBAN TO WARWICK AVENUE.</li> <li>12.11 2206LS2206LS00056330 - LELLOS DRIFT TO TURTON</li> <li>FROM APPROVED TAXI RANK LOAD PROCEED WITH LELLOS DRIFT 5 TO SPOFU ROAD TO TURTON LOCATION.</li> <li>12.12 2206LS2206LS00056330 - LELLOS DRIFT TO TURTON</li> <li>FROM APPROVED TAXI RANK LOAD PROCEED WITH LELLOS DRIFT 5 TO SPOFU ROAD PROCEED TO TURTON LOCATION.</li> <li>12.12 2206LS2206LS00056331 - LELLOS DRIFT TO TURTON</li> <li>FROM APPROVED TAXI RANK LOAD PROCEED WITH LELLOS DRIFT 5 PROCEED WITH D955 BHOBHWENI LOATION PROCEED TO R102 PROCEED WITH N2 KPREWAY PROCEED WITH M1 VA WARKIKA TAXI RANK.</li> <li>12.13 2206LS2206LS00056332 - EMADUNGENI TO UMBONA</li> <li>FROM APPROVED TAXI RANK LOAD AND PROCEED WITH MADUNGENI ROAD PROCEED WITH P75 TO P197 PROCEED TO R102 PROCEED WITH M2 WARKIKA TAXI RANK.</li> <li>12.14 2206LS2206LS00056326 - QOLOQOLO TO SCOTTBURGH</li> <li>FROM APPROVED TAXI RANK LOAD AND PROCEED WITH MADUNGENI ROAD PROCEED WITH P197 TO P75 TO QOLOQOLO LOACTION.</li> <li>12.15 2206LS2006S110056327 - SCOTTBURGH TO PROCEED WITH P197 TO P75 TO QOLOQOLO LOACTION.</li> <li>12.16 2209WC2206K10056990 - QOLOQOLO TO SCOTTBURGH</li> <li>FROM APPROVED TAXI RANK LOAD PROCEED WITH P33 TO P2</li></ul>   | 12.6  | 2206LS2206LS00                                   | 0056322 - TURTON TO QOLOQOLO.  |                                       |   |  |
| FROM APPROVED TAXI RANK LOAD AN PROCEED N2 SOUTH AND PROCEED WITH M4 PROCEED N2 SOUTH AND PROCEED WITH P197 TO P75 AND PROCEED WITH LELLOS DRIFT 5 TO D955 TO NOMOY LOCATION.         12.8       2206LS2206LS00056325 - DURBAN TO EMADUNGENI         FROM APPROVED TAXI RANK LOAD AND PROCEED WITH M4 PROCEED WITH N2 SOUTH PROCEED WITH P197 TO P75 PROCEED WITH UMGAI ROAD TO MADUNGENI ROAD TO MADUNGENI ROAD TO MADUNGENI ROAD TO MADUNGENI AREA.         12.9       2206LS2206LS00056328 - DADENI TO DURBAN         FROM APPROVED TAXI RANK LOAD AND PROCEED WITH D955 PROCEED LELLOS DRIFT TO P75 PROCEED WITH N2 NORTH PROCEED WITH M4 DURBAN TO WARWICK AVENUE.         12.10       2206LS2206LS00056329 - HYMAN TO TURTON         FROM APPROVED TAXI LOAD PROCEED WITH LELLOS DRIFT 5 PROCEEWD WITH SPOFU ROAD TO TURTON LOCATION.         12.11       2206LS2206LS00056330 - LELLOS DRIFT TO TURTON         FROM APPROVED TAXI RANK LOAD PROCEED WITH LELLOS DRIFT 5 TO SPOFU ROAD PROCEED TO TURTON LOCATION.         12.12       2206LS2206LS00056331 - LELLOS DRIFT TO DURBAN         FROM APPROVED TAXI RANK LOAD PROCEED WITH LELLOS DRIFT 5 PROCEED WITH D955 BHOBHWENI LOATION PROCEED TO R102 PROCEED WITH N2 FREEWAY PROCEED WITH M4 TO WARWICK TAXI RANK.         12.13       2206LS2206LS00056332 - EMADUNGENI TO UMGOHA         FROM APPROVED TAXI RANK LOAD AND PROCEED WITH MADUNGENI ROAD PROCEED WITH P197 TO P197 PROCEED TO UMHOHA TAXI RANK.         12.14       2206LS2206LS10056327 - SCOTTBURGH         FROM APPROVED TAXI RANK LOAD AND PROCEED WITH P197 TO P75 TO QOLOQOLO LOACTION.  |       |  |  | ROAD PROCEED WI                       | TH LELLOS DRIFT 5 TO QOLOQOLO LOCATION.   |  |
| <ul> <li>12.8 2206LS2206LS00056325 - DURBAN TO EMADUNGENI<br/>FROM APPROVED TAXI RANK LOAD AND PROCEED WITH M4 PROCEED WITH N2 SOUTH PROCEED WITH P197 TO P75 PROCEED WITH UMGAI ROAD<br/>TO MADUNGENI ROAD TO MADUNGENI AREA.</li> <li>12.9 2206LS2206LS00056328 - DADENI TO DURBAN<br/>FROM APPROVED TAXI RANK LOAD AND PROCEED WITH D955 PROCEED LELLOS DRIFT TO P75 PROCEED WITH N2 NORTH PROCEED WITH M4<br/>DURBAN TO WARWICK AVENUE.</li> <li>12.10 2206LS2206LS00056329 - HYMAN TO TURTON<br/>FROM APPROVED TAXI RANK LOAD PROCEED WITH LELLOS DRIFT 5 PROCEEWD WITH SPOFU ROAD TO TURTON LOCATION.</li> <li>12.11 2206LS2206LS00056330 - LELLOS DRIFT TO TURTON<br/>FROM APPROVED TAXI RANK LOAD PROCEED WITH LELLOS DRIFT 5 TO SPOFU ROAD PROCEED TO TURTON LOCATION.</li> <li>12.12 2206LS2206LS00056331 - LELLOS DRIFT TO DURBAN<br/>FROM APPROVED TAXI RANK AND PROCEED WITH LELLOS DRIFT 5 TO SPOFU ROAD PROCEED TO TURTON LOCATION.</li> <li>12.12 2206LS2206LS00056331 - LELLOS DRIFT TO DURBAN<br/>FROM APPROVED TAXI RANK AND PROCEED EITH LELLOS DRIFT 5 PROCEED WITH D955 BHOBHWENI LOATION PROCEED TO R102 PROCEED WITH<br/>N2 FREEWAY PROCEED AXI RANK AND PROCEED EITH LELLOS DRIFT 5 PROCEED WITH D955 BHOBHWENI LOATION PROCEED TO R102 PROCEED WITH<br/>N2 FREEWAY PROCEED TAXI RANK AND PROCEED EITH LELLOS DRIFT 5 PROCEED WITH D955 BHOBHWENI LOATION PROCEED TO R102 PROCEED WITH<br/>N2 FREEWAY PROCEED TAXI RANK LOAD AND PROCEED WITH MADUNGENI ROAD PROCEED WITH P75 TO P197 PROCEED TO UMHOHA TAXI RANK.</li> <li>12.13 2206LS2206LS00056332 - EMADUNGENI TO UMGOHA<br/>FROM APPROVED TAXI RANK LOAD AND PROCEED WITH MADUNGENI ROAD PROCEED WITH P75 TO P197 PROCEED TO UMHOHA TAXI RANK.</li> <li>12.14 2206LS2206LS10056332 - SCOTTBURGH<br/>FROM APPROVED TAXI RANK LOAD PROCEED WITH P75 PICK UP PROCEED WITH P197 TO P75 TO QOLOQOLO LOACTION.</li> <li>12.15 2206SH206LS10056332 - SCOTTBURGH TO QOLOQOLO<br/>FROM APPROVED TAXI RANK LOAD PROCEED WITH P23 TO P22 PROCEED WITH P197 TO P75 TO QOLOQOLO LOACTION.</li> <li>12.16 2209WC2206A10055990 - QOLOQOLO TO WITHOT.<br/>FROM APPROVED TAXI RANK PICK UP AND PROCEED WITH P23 TO P22 PROCE</li></ul> | 12.7  | FROM APPROVE                                     | ED TAXI RANK LOAD AN PROCEED N2 SOUTH AN   |                                       | M4 PROCEED N2 SOUTH AND PROCEED WITH P197 TO P75 AND  |  |
| <ul> <li>FROM APPROVED TAXI RANK LOAD AND PROCEED WITH M4 PROCEED WITH N2 SOUTH PROCEED WITH P197 TO P75 PROCEED WITH UMGAI ROAD<br/>TO MADUNGENI ROAD TO MADUNGENI AREA.</li> <li>2206L52206L500056328 - DADENI TO DURBAN</li> <li>FROM APPROVED TAXI RANK LOAD AND PROCEED WITH D955 PROCEED LELLOS DRIFT TO P75 PROCEED WITH P107 TO P75 PROCEED WITH PROCEED WITH M4<br/>DURBAN TO WARWICK AVENUE.</li> <li>2206L52206L500056329 - HYMAN TO TURTON</li> <li>FROM APPROVED TAXI LOAD PROCEED WITH LELLOS DRIFT 5 PROCEEWD WITH SPOFU ROAD TO TURTON LOCATION.</li> <li>12.11 2206L52206L500056330 - LELLOS DRIFT TO TURTON</li> <li>FROM APPROVED TAXI RANK LOAD AND PROCEED WITH LELLOS DRIFT 5 TO SPOFU ROAD PROCEED TO TURTON LOCATION.</li> <li>12.12 2206L52206L500056331 - LELLOS DRIFT TO TURTON</li> <li>FROM APPROVED TAXI RANK AND PROCEED WITH LELLOS DRIFT 5 PROCEED WITH D955 BHOBHWENI LOATION PROCEED TO R102 PROCEED WITH<br/>N2 FREEWAY PROCEED TAXI RANK AND PROCEED EITH LELLOS DRIFT 5 PROCEED WITH D955 BHOBHWENI LOATION PROCEED TO R102 PROCEED WITH<br/>N2 FREEWAY PROCEED TAXI RANK AND PROCEED WITH MADUNGENI ROAD PROCEED WITH P75 TO P197 PROCEED TO UMHOHA TAXI RANK.</li> <li>12.13 2206L52206L500056332 - EMADUNGENI TO UMGOHA</li> <li>FROM APPROVED TAXI RANK LOAD AND PROCEED WITH MADUNGENI ROAD PROCEED WITH P75 TO P197 PROCEED TO UMHOHA TAXI RANK.</li> <li>12.14 2206L52206L510056326 - QOLQQLO TO SCOTTBURGH</li> <li>FROM APPROVED TAXI RANK LOAD PROCEED WITH P75 PICK UP PROCEED WITH P197 TO P75 TO QOLQQLO LOACTION.</li> <li>12.15 2206SH2206L510056327 - SCOTTBURGH TO QOLQQULO</li> <li>FROM APPROVED TAXI RANK LOAD PROCEED WITH P23 TO P22 PROCEED WITH P197 TO P75 TO QOLQQULO LOACTION.</li> <li>12.16 2209WC2206V10055990 - QOLQQULO TO UMZINTO.</li> <li>FROM QOLQQULO TAXI RANK PICK UP AND PROCEED WITH P03 TO P75 JOINING UMZINTO TAXI RANK DIRECT AND RETURN.</li> <li>12.17 2209WC2206710055993 - QOLQQULO TO ND PROCEED WITH P03 TO P75 JOINING UMZINTO TAXI RANK DIRECT AND RETURN.</li> <li>12.17 2209WC2206710055993 - QOLQQULO TO ND PROCEED WITH ROAD P75 JOINING UMZINTO</li></ul>   | 12.8  |  |  | IN.                                   |   |  |
| <ul> <li>12.9 2206LS2206LS00056328 - DADENI TO DURBAN</li> <li>FROM APPROVED TAXI RANK LOAD AND PROCEED WITH D955 PROCEED LELLOS DRIFT TO P75 PROCEED WITH N2 NORTH PROCEED WITH M4<br/>DURBAN TO WARWICK AVENUE.</li> <li>12.10 2206LS2206LS00056329 - HYMAN TO TURTON</li> <li>FROM APPROVED TAXI LOAD PROCEED WITH LELLOS DRIFT 5 PROCEEWD WITH SPOFU ROAD TO TURTON LOCATION.</li> <li>12.11 2206LS2206LS00056330 - LELLOS DRIFT TO TURTON</li> <li>FROM APPROVED TAXI RANK LOAD PROCEED WITH LELLOS DRIFT 5 TO SPOFU ROAD PROCEED TO TURTON LOCATION.</li> <li>12.12 2206LS206LS00056331 - LELLOS DRIFT TO DURBAN</li> <li>FROM APPROVED TAXI RANK AND PROCEED EITH LELLOS DRIFT 5 PROCEED WITH D955 BHOBHWENI LOATION PROCEED TO R102 PROCEED WITH N2 VRAWICK TAXI RANK.</li> <li>12.13 2206LS2206LS00056332 - EMADUNGENI TO UMGOHA</li> <li>FROM APPROVED TAXI RANK LOAD PROCEED WITH MADUNGENI ROAD PROCEED WITH P75 TO P197 PROCEED TO UMHOHA TAXI RANK.</li> <li>12.14 2206LS2206LS00056326 - QOLOQOLO TO SCOTTBURGH</li> <li>FROM APPROVED TAXI RANK LOAD PROCEED WITH P75 PICK UP PROCEED WITH P197VIA UMZINTO PROCEED WITH P22 TO P23 TO SCOTTBURGH</li> <li>FROM APPROVED TAXI RANK LOAD PROCEED WITH P25 TO P22 PROCEED WITH P197 TO P75 TO QOLOQOLO LOACTION.</li> <li>12.16 2206N2206EX10056937 - SCOTTBURGH TO QOLOQOLO</li> <li>FROM APPROVED TAXI RANK LOAD PROCEED WITH P23 TO P22 PROCEED WITH P197 TO P75 TO QOLOQOLO LOACTION.</li> <li>12.16 2209WC2206710055999 - QOLOQOLO TO UMZINTO.</li> <li>FROM QOLOQOLO TAXI RANK PICK UP AND PROCEED WITH P23 TO P22 PROCEED WITH P197 TO P75 TO QOLOQOLO LOACTION.</li> <li>12.16 2209WC22067110055999 - QOLOQOLO TO UMZINTO.</li> <li>FROM QOLOQOLO TAXI RANK PICK UP AND PROCEED WITH ROAD P75 JOINING UMZINTO TAXI RANK DIRECT AND RETURN.</li> <li>12.17 209WC22067A10055993 - QOLOQOLO TO ON THAP PROCEED WITH ROAD P75 JOINING UMZINTO TAXI RANK DIRECT AND RETURN.</li> <li>12.17 209WC22067A10055993 - QOLOQOLO TO PORT SHEPSTONE</li> <li>FROM QOLOQOLO PROCEED WITH P75 PICK AND PROCEED WITH LELLOS DRIFT 5 PICK UP AND PROCEED WITH SPOFU ROAD PICK</li></ul>  | 12.0  | FROM APPROVE                                     | ED TAXI RANK LOAD AND PROCEED WITH M4 PF   | ROCEED WITH N2 SC                     | OUTH PROCEED WITH P197 TO P75 PROCEED WITH UMGAI ROAD   |  |
| DURBAN TO WARWICK AVENUE.         12.10       2206LS2206LS00056329 - HYMAN TO TURTON         FROM APPROVED TAXI LOAD PROCEED WITH LELLOS DRIFT 5 PROCEEWD WITH SPOFU ROAD TO TURTON LOCATION.         12.11       2206LS2206LS00056330 - LELLOS DRIFT TO TURTON         FROM APPROVED TAXI RANK LOAD PROCEED WITH LELLOS DRIFT 5 TO SPOFU ROAD PROCEED TO TURTON LOCATION.         12.12       2206LS2206LS00056331 - LELLOS DRIFT TO DURBAN         FROM APPROVED TAXI RANK AND PROCEED EITH LELLOS DRIFT 5 PROCEED WITH D955 BHOBHWENI LOATION PROCEED TO R102 PROCEED WITH N2 FREEWAY PROCEED WITH M4 TO WARWICK TAXI RANK.         12.13       2206LS2206LS00056332 - EMADUNGENI TO UMGOHA         FROM APPROVED TAXI RANK LOAD AND PROCEED WITH MADUNGENI ROAD PROCEED WITH P75 TO P197 PROCEED TO UMHOHA TAXI RANK.         12.14       2206LS2206LS00056323 - EMADUNGENI TO MGOHA         FROM APPROVED TAXI RANK LOAD AND PROCEED WITH MADUNGENI ROAD PROCEED WITH P75 TO P197 PROCEED TO UMHOHA TAXI RANK.         12.14       2206LS2206SH10056326 - QOLOQOLO TO SCOTTBURGH         FROM APPROVED TAXI RANK LOAD PROCEED WITH P75 PICK UP PROCEED WITH P197VIA UMZINTO PROCEED WITH P22 TO P23 TO SCOTTBURGH         TAXI RANK.       12.15         2206SH2206LS10056327 - SCOTTBURGH TO QOLOQOLO         FROM APPROVED TAXI RANK LOAD PROCEED WITH P23 TO P22 PROCEED WITH P197 TO P75 TO QOLOQOLO LOACTION.         12.15       2209KC2206KV10055990 - QOLOQOLO TO UMZINTO.         FROM QOLOQOLO TAXI RANK LOAD PROCEED WITH ROAD P75 JOINING UM  | 12.9  |  |  |                                       |   |  |
| <ul> <li>FROM APPROVED TAXI LOAD PROCEED WITH LELLOS DRIFT 5 PROCEEWD WITH SPOFU ROAD TO TURTON LOCATION.</li> <li>12.11 2206LS206LS00056330 - LELLOS DRIFT TO TURTON</li> <li>FROM APPROVED TAXI RANK LOAD PROCEED WITH LELLOS DRIFT 5 TO SPOFU ROAD PROCEED TO TURTON LOCATION.</li> <li>12.12 2206LS206LS00056331 - LELLOS DRIFT TO DURBAN</li> <li>FROM APPROVED TAXI RANK AND PROCEED EITH LELLOS DRIFT 5 PROCEED WITH D955 BHOBHWENI LOATION PROCEED TO R102 PROCEED WITH N2 FREEWAY PROCEED WITH M4 TO WARWICK TAXI RANK.</li> <li>12.13 2206LS2206LS00056332 - EMADUNGENI TO UMGOHA</li> <li>FROM APPROVED TAXI RANK LOAD AND PROCEED WITH MADUNGENI ROAD PROCEED WITH P75 TO P197 PROCEED TO UMHOHA TAXI RANK.</li> <li>12.14 2206LS2206SH10056326 - QOLOQOLO TO SCOTTBURGH</li> <li>FROM APPROVED TAXI RANK LOAD PROCEED WITH P75 PICK UP PROCEED WITH P197VIA UMZINTO PROCEED WITH P22 TO P23 TO SCOTTBURGH</li> <li>TAXI RANK.</li> <li>12.15 2206SH2206LS10056327 - SCOTTBURGH TO QOLOQOLO</li> <li>FROM APPROVED TAXI RANK LOAD PROCEED WITH P23 TO P22 PROCEED WITH P197 TO P75 TO QOLOQOLO LOACTION.</li> <li>12.16 2209WC22066V10055939 - QOLOQOLO TO UMZINTO.</li> <li>FROM QOLOQOLO TAXI RANK PICK UP AND PROCEED WITH ROAD P75 JOINING UMZINTO TAXI RANK DIRECT AND RETURN.</li> <li>12.17 2209WC22067A10055933 - QOLOQOLO TO PORT SHEPSTONE</li> <li>FROM QOLOQOLO PROCEED WITH P75 PICK AND PROCEED WITH LELLOS DRIFT 5 PICK UP AND PROCEED WITH SPOFU ROAD PICK UP AND</li> </ul>   |       |  |  | PROCEED LELLOS E                      | RIFT TO P75 PROCEED WITH N2 NORTH PROCEED WITH M4   |  |
| <ul> <li>12.11 2206LS2206LS00056330 - LELLOS DRIFT TO TURTON<br/>FROM APPROVED TAXI RANK LOAD PROCEED WITH LELLOS DRIFT 5 TO SPOFU ROAD PROCEED TO TURTON LOCATION.</li> <li>12.12 2206LS2206LS00056331 - LELLOS DRIFT TO DURBAN<br/>FROM APPROVED TAXI RANK AND PROCEED EITH LELLOS DRIFT 5 PROCEED WITH D955 BHOBHWENI LOATION PROCEED TO R102 PROCEED WITH<br/>N2 FREEWAY PROCEED WITH M4 TO WARWICK TAXI RANK.</li> <li>12.13 2206LS2206LS00056332 - EMADUNGENI TO UMGOHA<br/>FROM APPROVED TAXI RANK LOAD AND PROCEED WITH MADUNGENI ROAD PROCEED WITH P75 TO P197 PROCEED TO UMHOHA TAXI RANK.</li> <li>12.14 2206LS2206SH10056326 - QOLOQOLO TO SCOTTBURGH<br/>FROM APPROVED TAXI RANK LOAD PROCEED WITH P75 PICK UP PROCEED WITH P197VIA UMZINTO PROCEED WITH P22 TO P23 TO SCOTTBURGH<br/>TAXI RANK.</li> <li>12.15 2206SH2206LS10056327 - SCOTTBURGH TO QOLOQOLO<br/>FROM APPROVED TAXI RANK LOAD PROCEED WITH P23 TO P22 PROCEED WITH P197 TO P75 TO QOLOQOLO LOACTION.</li> <li>12.16 2209WC22066V10055990 - QOLOQOLO TO UMZINTO.<br/>FROM QOLOQOLO TAXI RANK PICK UP AND PROCEED WITH ROAD P75 JOINING UMZINTO TAXI RANK DIRECT AND RETURN.</li> <li>12.17 2209WC22067A10055993 - QOLOQOLO TO PORT SHEPSTONE<br/>FROM QOLOQOLO PROCEED WITH P75 PICK AND PROCEED WITH LELLOS DRIFT 5 PICK UP AND PROCEED WITH SPOFU ROAD PICK UP AND</li> </ul>   | 12.10 | 2206LS2206LS00                                   | 0056329 - HYMAN TO TURTON  |                                       |   |  |
| <ul> <li>12.12 2206LS2206LS00056331 - LELLOS DRIFT TO DURBAN<br/>FROM APPROVED TAXI RANK AND PROCEED EITH LELLOS DRIFT 5 PROCEED WITH D955 BHOBHWENI LOATION PROCEED TO R102 PROCEED WITH<br/>N2 FREEWAY PROCEED WITH M4 TO WARWICK TAXI RANK.</li> <li>12.13 2206LS2206LS00056332 - EMADUNGENI TO UMGOHA<br/>FROM APPROVED TAXI RANK LOAD AND PROCEED WITH MADUNGENI ROAD PROCEED WITH P75 TO P197 PROCEED TO UMHOHA TAXI RANK.</li> <li>12.14 2206LS2206SH10056326 - QOLOQOLO TO SCOTTBURGH<br/>FROM APPROVED TAXI RANK LOAD PROCEED WITH P75 PICK UP PROCEED WITH P197VIA UMZINTO PROCEED WITH P22 TO P23 TO SCOTTBURGH<br/>TAXI RANK.</li> <li>12.15 2206SH2206LS10056327 - SCOTTBURGH TO QOLOQOLO<br/>FROM APPROVED TAXI TRANK LOAD PROCEED WITH P23 TO P22 PROCEED WITH P197 TO P75 TO QOLOQOLO LOACTION.</li> <li>12.16 2209WC22066V10055990 - QOLOQOLO TO UMZINTO.<br/>FROM QOLOQOLO TAXI RANK PICK UP AND PROCEED WITH ROAD P75 JOINING UMZINTO TAXI RANK DIRECT AND RETURN.</li> <li>12.17 2209WC22067A10055993 - QOLOQOLO TO PORT SHEPSTONE<br/>FROM QOLOQOLO PROCEED WITH P75 PICK AND PROCEED WITH LELLOS DRIFT 5 PICK UP AND PROCEED WITH SPOFU ROAD PICK UP AND</li> </ul>  | 12.11 |  |  | PROCEEWD WITH S                       | POFU ROAD TO TURTON LOCATION.   |  |
| FROM APPROVED TAXI RANK AND PROCEED EITH LELLOS DRIFT 5 PROCEED WITH D955 BHOBHWENI LOATION PROCEED TO R102 PROCEED WITH N2 FREEWAY PROCEED WITH M4 TO WARWICK TAXI RANK.         12.13       2206LS2206LS00056332 - EMADUNGENI TO UMGOHA         FROM APPROVED TAXI RANK LOAD AND PROCEED WITH MADUNGENI ROAD PROCEED WITH P75 TO P197 PROCEED TO UMHOHA TAXI RANK.         12.14       2206LS2206SH10056326 - QOLOQOLO TO SCOTTBURGH         FROM APPROVED TAXI RANK LOAD PROCEED WITH P75 PICK UP PROCEED WITH P197VIA UMZINTO PROCEED WITH P22 TO P23 TO SCOTTBURGH         12.14       2206SH2206LS10056327 - SCOTTBURGH TO QOLOQOLO         FROM APPROVED TAXI RANK LOAD PROCEED WITH P23 TO P22 PROCEED WITH P197 TO P75 TO QOLOQOLO LOACTION.         12.15       2209WC22066V10055990 - QOLOQOLO TO UMZINTO.         FROM QOLOQOLO TAXI RANK PICK UP AND PROCEED WITH ROAD P75 JOINING UMZINTO TAXI RANK DIRECT AND RETURN.         12.17       2209WC22067A10055993 - QOLOQOLO TO PORT SHEPSTONE         FROM QOLOQOLO PROCEED WITH P75 PICK AND PROCEED WITH LELLOS DRIFT 5 PICK UP AND PROCEED WITH SPOFU ROAD PICK UP AND   |       | FROM APPROVE                                     | ED TAXI RANK LOAD PROCEED WITH LELLOS DF   | RIFT 5 TO SPOFU RC                    | AD PROCEED TO TURTON LOCATION.  |  |
| N2 FREEWAY PROCEED WITH M4 TO WARWICK TAXI RANK.         12.13       2206LS2206LS00056332 - EMADUNGENI TO UMGOHA         FROM APPROVED TAXI RANK LOAD AND PROCEED WITH MADUNGENI ROAD PROCEED WITH P75 TO P197 PROCEED TO UMHOHA TAXI RANK.         12.14       2206LS2206SH10056326 - QOLOQOLO TO SCOTTBURGH         FROM APPROVED TAXI RANK LOAD PROCEED WITH P75 PICK UP PROCEED WITH P197VIA UMZINTO PROCEED WITH P22 TO P23 TO SCOTTBURGH         TAXI RANK.         12.15       2206SH2206LS10056327 - SCOTTBURGH TO QOLOQOLO         FROM APPROVED TAXI RANK LOAD PROCEED WITH P23 TO P22 PROCEED WITH P197 TO P75 TO QOLOQOLO LOACTION.         12.16       2209WC22066V10055990 - QOLOQOLO TO UMZINTO.         FROM QOLOQOLO TAXI RANK PICK UP AND PROCEED WITH ROAD P75 JOINING UMZINTO TAXI RANK DIRECT AND RETURN.         12.17       2209WC22067A10055993 - QOLOQOLO TO PORT SHEPSTONE         FROM QOLOQOLO PROCEED WITH P75 PICK AND PROCEED WITH LELLOS DRIFT 5 PICK UP AND PROCEED WITH SPOFU ROAD PICK UP AND   | 12.12 | 2206LS2206LS00                                   | 0056331 - LELLOS DRIFT TO DURBAN   |                                       |   |  |
| FROM APPROVED TAXI RANK LOAD AND PROCEED WITH MADUNGENI ROAD PROCEED WITH P75 TO P197 PROCEED TO UMHOHA TAXI RANK.         12.14       2206LS2206SH10056326 - QOLOQOLO TO SCOTTBURGH         FROM APPROVED TAXI RANK LOAD PROCEED WITH P75 PICK UP PROCEED WITH P197VIA UMZINTO PROCEED WITH P22 TO P23 TO SCOTTBURGH         12.15       2206SH2206LS10056327 - SCOTTBURGH TO QOLOQOLO         FROM APPROVED TAXI TRANK LOAD PROCEED WITH P23 TO P22 PROCEED WITH P197 TO P75 TO QOLOQOLO LOACTION.         12.16       2209WC22066V10055990 - QOLOQOLO TO UMZINTO.         FROM QOLOQOLO TAXI RANK PICK UP AND PROCEED WITH ROAD P75 JOINING UMZINTO TAXI RANK DIRECT AND RETURN.         12.17       2209WC22067A10055993 - QOLOQOLO TO PORT SHEPSTONE         FROM QOLOQOLO PROCEED WITH P75 PICK AND PROCEED WITH LELLOS DRIFT 5 PICK UP AND PROCEED WITH SPOFU ROAD PICK UP AND  |       | N2 FREEWAY P                                     | ROCEED WITH M4 TO WARWICK TAXI RANK.   | FT 5 PROCEED WITH                     | D955 BHOBHWENI LOATION PROCEED TO R102 PROCEED WITH   |  |
| FROM APPROVED TAXI RANK LOAD PROCEED WITH P75 PICK UP PROCEED WITH P197VIA UMZINTO PROCEED WITH P22 TO P23 TO SCOTTBURGH<br>TAXI RANK.         12.15       2206SH2206LS10056327 - SCOTTBURGH TO QOLOQOLO         FROM APPROVED TAXI TRANK LOAD PROCEED WITH P23 TO P22 PROCEED WITH P197 TO P75 TO QOLOQOLO LOACTION.         12.16       2209WC22066V10055990 - QOLOQOLO TO UMZINTO.         FROM QOLOQOLO TAXI RANK PICK UP AND PROCEED WITH ROAD P75 JOINING UMZINTO TAXI RANK DIRECT AND RETURN.         12.17       2209WC22067A10055993 - QOLOQOLO TO PORT SHEPSTONE         FROM QOLOQOLO PROCEED WITH P75 PICK AND PROCEED WITH LELLOS DRIFT 5 PICK UP AND PROCEED WITH SPOFU ROAD PICK UP AND   | 12.13 |  |  | JNGENI ROAD PROC                      | EED WITH P75 TO P197 PROCEED TO UMHOHA TAXI RANK.   |  |
| TAXI RANK.         12.15       2206SH2206LS10056327 - SCOTTBURGH TO QOLOQOLO         FROM APPROVED TAXI TRANK LOAD PROCEED WITH P23 TO P22 PROCEED WITH P197 TO P75 TO QOLOQOLO LOACTION.         12.16       2209WC22066V10055990 - QOLOQOLO TO UMZINTO.         FROM QOLOQOLO TAXI RANK PICK UP AND PROCEED WITH ROAD P75 JOINING UMZINTO TAXI RANK DIRECT AND RETURN.         12.17       2209WC22067A10055993 - QOLOQOLO TO PORT SHEPSTONE         FROM QOLOQOLO PROCEED WITH P75 PICK AND PROCEED WITH LELLOS DRIFT 5 PICK UP AND PROCEED WITH SPOFU ROAD PICK UP AND   | 12.14 | 2206LS2206SH1                                    | 0056326 - QOLOQOLO TO SCOTTBURGH   |                                       |   |  |
| FROM APPROVED TAXI TRANK LOAD PROCEED WITH P23 TO P22 PROCEED WITH P197 TO P75 TO QOLOQOLO LOACTION.         12.16       2209WC22066V10055990 - QOLOQOLO TO UMZINTO.         FROM QOLOQOLO TAXI RANK PICK UP AND PROCEED WITH ROAD P75 JOINING UMZINTO TAXI RANK DIRECT AND RETURN.         12.17       2209WC22067A10055993 - QOLOQOLO TO PORT SHEPSTONE         FROM QOLOQOLO PROCEED WITH P75 PICK AND PROCEED WITH LELLOS DRIFT 5 PICK UP AND PROCEED WITH SPOFU ROAD PICK UP AND  |       |  | ED TAXI RANK LOAD PROCEED WITH P75 PICK L  | JP PROCEED WITH F                     | 197VIA UMZINTO PROCEED WITH P22 TO P23 TO SCOTTBURGH  |  |
| 12.16       2209WC22066V10055990 - QOLOQOLO TO UMZINTO.         FROM QOLOQOLO TAXI RANK PICK UP AND PROCEED WITH ROAD P75 JOINING UMZINTO TAXI RANK DIRECT AND RETURN.         12.17       2209WC22067A10055993 - QOLOQOLO TO PORT SHEPSTONE         FROM QOLOQOLO PROCEED WITH P75 PICK AND PROCEED WITH LELLOS DRIFT 5 PICK UP AND PROCEED WITH SPOFU ROAD PICK UP AND   | 12.15 | 15 2206SH2206LS10056327 - SCOTTBURGH TO QOLOQOLO |  |                                       |   |  |
| FROM QOLOQOLO TAXI RANK PICK UP AND PROCEED WITH ROAD P75 JOINING UMZINTO TAXI RANK DIRECT AND RETURN.         12.17       2209WC22067A10055993 - QOLOQOLO TO PORT SHEPSTONE         FROM QOLOQOLO PROCEED WITH P75 PICK AND PROCEED WITH LELLOS DRIFT 5 PICK UP AND PROCEED WITH SPOFU ROAD PICK UP AND   |       | FROM APPROVE                                     | ED TAXI TRANK LOAD PROCEED WITH P23 TO P   | 22 PROCEED WITH F                     | 2197 TO P75 TO QOLOQOLO LOACTION.   |  |
| 12.17       2209WC22067A10055993 - QOLOQOLO TO PORT SHEPSTONE         FROM QOLOQOLO PROCEED WITH P75 PICK AND PROCEED WITH LELLOS DRIFT 5 PICK UP AND PROCEED WITH SPOFU ROAD PICK UP AND  | 12.16 | 2209WC22066V1                                    | 0055990 - QOLOQOLO TO UMZINTO.   |                                       |   |  |
| FROM QOLOQOLO PROCEED WITH P75 PICK AND PROCEED WITH LELLOS DRIFT 5 PICK UP AND PROCEED WITH SPOFU ROAD PICK UP AND  |       |  |  | DAD P75 JOINING UN                    | ZINTO TAXI RANK DIRECT AND RETURN.  |  |
|  | 12.17 |  |  |                                       |   |  |
|  |       |  |  |                                       |   |  |

|       |  | <b>transport</b> Department: Transport Province of KwaZulu-Nata     | <b>GAZETTE</b><br>LGKZNG48-2023-MAR<br>REGION: ALL  |
|-------|--|---|---|
| 12.18 | 2209WC2206LS0                                    | 00055991 - QOLOQOLO TO DURBAN.                                      |   |
|       | OFF ONLY PROC<br>OFF ONLY PROC                   | CEED TO M35 ROAD DROP OFF ONLY F<br>CEED TO R102 DROP OFF ONLY PROC | WITH P197 ROAD, FROM P19 TO N2 FREEWAY PROCEEDING TO DURBAN JOYNER ROAD DROP<br>ROCEED WITH PROSPECTON ROAD JOINING OLD MAIN ROAD ISIPINGO JOINING M35 DROP<br>ED WITH HIMALAYA ROAD DROP OFF ONLY PROCEED TO M4 FREEWAY TO DURBAN RANK IN<br>BACK TO N2 DIRECT AND RETURN TO KWA QOLOQOLO.   |
| 12.19 | 2209WC2206LS0                                    | 00055995 - NOMOYI TO DURBAN   |   |
|       | PICK UP AND PR<br>RANK DROP OFF<br>WITH M35 DROP | ROCEED WITH ROAD P197 INTO UMZIN<br>F ONLY PROCEED WITH N2 FREEWAY  | I D955 ROAD PICK UP PROCEED WITH LELLOS DRIFT 5 PICK UP A PROCEED WITH ROAD P75<br>TO TAXI RANK, DROP OFF ONLY WITH ROAD P22 JOIN P23 ROAD INTO SCOTTBURGH TAXI<br>NTO ISIPINGO DROP OFF ONLY, PROCEED WITH JOYNER ROADE DROP OFF ONLY PROCEED<br>AD WITH RANA ROAD DROP OFF ONLY PROCEED WITH M35 DROP OFF ONLY CROSS<br>_Y PROCEED. |
| 12.20 | 2209WC2209WC                                     | 00055992 - QOLOQOLO TO TURTON                                       |   |
|       |  | LO PROCEED WITH P75 PICK UP AND I<br>NK AND LOAD BACK TO QOLOQOLO.  | ROCEED WITH LELLOS DRIFT 5 PICK UP PROCEED WITH SPOFU ROAD PICK UP AND PROCEED  |

|       |   | transport   |                                       | GAZETTE  |
|-------|---|---|---------------------------------------|--|
| 0     |   | Department:   |                                       | LGKZNG48-2023-MAR  |
| 4     |   | Transport<br><b>Province of KwaZulu-Natal</b>                                     |                                       | REGION: ALL  |
|       | SAME SAME   |   |                                       |  |
| 1)    |   | nber: APP0150897  | 2)                                    | Gazette Number: LGKZNG48-2023-MAR  |
| 3)    | Applicant: MM N<br>ID NO. 79091153<br>Association: QC |   | 4)                                    | Applicant Address:<br>P.O BOX 11321<br>QOLOQOLO<br>4200  |
| 5)    | Existing Licence<br>ID NO. NOT APF                    | Holder: NOT APPLICABLE  | 6)                                    | Existing Licence Holder Address:<br>NOT APPLICABLE   |
| 7)    | Type of applicat                                      | ion: NEW OPERATING LICENCE  | 8)                                    | Operating Licence Number: NOTAVAILABLE   |
| 9)    | Vehicle Type: M                                       | INIBUS  | 10)                                   | 1 X 15 (SEATED) + 0 (STANDING)   |
| 11)   | Region: UGU-O   | GWINI   |                                       |  |
| 12.1  | 22066V2206LS10  | 0056319 - UMZINTO TO QOLOQOLO   |                                       |  |
|       |   | D TAXI RANK LOAD AND PROCEED WITH P197  | AND PROCEED WITH                      | HP75 TO QOLOQOLO LOCATION.   |
| 12.2  | 22067A2206LS10  | 0056323 - PORT SHEPSTONE TO QOLOQOLO  |                                       |  |
|       |   |   | PROCEED SPOFU R                       | OAD TO LELLAS DRIFT 5 TO QOLOQOLO LOCATION.  |
| 12.3  |   | 0056333 - NOMOYI TO UMZINTO   |                                       |  |
| 40.4  |   |   | TO LELLOS DRIFT 5                     | PROCEED WITH D955 TO HELLOS TO UMZINTO TAXI RANK.  |
| 12.4  |   |   |                                       |  |
|       | TAXI RANK DRO   | P OFF ONLY PROCEED WITH P22 PROCEED WI<br>JGH JOYNER ROAD PROCEED WITH M35 DROP   | TH P23 ROAD VIA SO<br>OFF ONLY PROCEE | TH ROAD P75 PICK UP PROCEED WITH ROAD P197 VIA UMZINTO<br>COTBURGH DROP OFF ONLY PROCEED WITH N2 FREEWAY VIA<br>D WITH M35 DROP OFF ONLY PROCEED WITH PROSPECTON ROAD<br>RBAN RANK DROP OFF AND LOAD BACK TO EMADUNGENI. |
| 12.5  | 2206LS2206LS00  | 056320 - DURBAN TO QOLOQOLO.  |                                       |  |
|       | LOCATION.   |   | DCEED WITH N2 SOL                     | JTH AND PROCEED WITH P197 TO P75 AND QOLOQOLO GET TO   |
| 12.6  | 2206LS2206LS00  | 0056322 - TURTON TO QOLOQOLO.   |                                       |  |
|       |   | ED TAXI RANK LOAD AND PROCEED TO SPOFU  | ROAD PROCEED WI                       | TH LELLOS DRIFT 5 TO QOLOQOLO LOCATION.  |
| 12.7  | FROM APPROVE  |   |                                       | M4 PROCEED N2 SOUTH AND PROCEED WITH P197 TO P75 AND   |
| 12.8  |   | LELLOS DRIFT 5 TO D955 TO NOMOYI LOCATIO<br>1056325 - DURBAN TO EMADUNGENI        | DN.                                   |  |
| 12.0  | FROM APPROVE  | ED TAXI RANK LOAD AND PROCEED WITH M4 PF  | ROCEED WITH N2 SC                     | DUTH PROCEED WITH P197 TO P75 PROCEED WITH UMGAI ROAD  |
| 12.9  |   | ROAD TO MADUNGENI AREA.<br>1056328 - DADENI TO DURBAN                             |                                       |  |
| 12.0  | FROM APPROVE  |   | PROCEED LELLOS [                      | DRIFT TO P75 PROCEED WITH N2 NORTH PROCEED WITH M4   |
| 12.10 |   | 0056329 - HYMAN TO TURTON   |                                       |  |
|       |   | ED TAXI LOAD PROCEED WITH LELLOS DRIFT 5  | PROCEEWD WITH S                       |  |
| 12.11 |   | 056330 - LELLOS DRIFT TO TURTON   |                                       |  |
|       | FROM APPROVE  | ED TAXI RANK LOAD PROCEED WITH LELLOS DF  | RIFT 5 TO SPOFU RO                    | DAD PROCEED TO TURTON LOCATION.  |
| 12.12 |   | 0056331 - LELLOS DRIFT TO DURBAN  |                                       |  |
|       |   | ED TAXI RANK AND PROCEED EITH LELLOS DRIF<br>ROCEED WITH M4 TO WARWICK TAXI RANK. | FT 5 PROCEED WITH                     | 1 D955 BHOBHWENI LOATION PROCEED TO R102 PROCEED WITH  |
| 12.13 | 2206LS2206LS00  | 056332 - EMADUNGENI TO UMGOHA   |                                       |  |
|       | FROM APPROVE  | D TAXI RANK LOAD AND PROCEED WITH MADU  | JNGENI ROAD PROC                      | EED WITH P75 TO P197 PROCEED TO UMHOHA TAXI RANK.  |
| 12.14 | 2206LS2206SH1   | 0056326 - QOLOQOLO TO SCOTTBURGH  |                                       |  |
|       | TAXI RANK.  |   | JP PROCEED WITH F                     | P197VIA UMZINTO PROCEED WITH P22 TO P23 TO SCOTTBURGH  |
| 12.15 | 2206SH2206LS1   | 0056327 - SCOTTBURGH TO QOLOQOLO  |                                       |  |
|       |   | ED TAXI TRANK LOAD PROCEED WITH P23 TO P  | 22 PROCEED WITH I                     | P197 TO P75 TO QOLOQOLO LOACTION.  |
| 12.16 | 2209WC22066V1   | 0055990 - QOLOQOLO TO UMZINTO.  |                                       |  |
|       |   | LO TAXI RANK PICK UP AND PROCEED WITH RC  | DAD P75 JOINING UN                    | IZINTO TAXI RANK DIRECT AND RETURN.  |
| 12.17 |   | 0055993 - QOLOQOLO TO PORT SHEPSTONE  |                                       |  |
|       |   | LO PROCEED WITH P75 PICK AND PROCEED WI<br>R102 DIRECT TO PORT SHEPSTONE RANK AND |                                       | PICK UP AND PROCEED WITH SPOFU ROAD PICK UP AND LOQOLO.  |



|          | transport           Department:           Transport           Province of KwaZulu-Natal  |   | GAZETTE<br>LGKZNG48-2023-MAR<br>REGION: ALL   |
|----------|--|---|---|
|          |  |   |   |
| 1)<br>3) | Application Number: APP0150898<br>Applicant: XN MASONDO<br>ID NO. 7909106201085<br>Association: MADADENI TAXI OWNERS ASSOCIATION                             | 2)<br>4)  | Gazette Number: LGKZNG48-2023-MAR<br>Applicant Address:<br>242 BLOCK 14<br>MEADOLANCE<br>2951   |
| 5)       | Existing Licence Holder: NOT APPLICABLE<br>ID NO. NOT APPLICABLE   | 6)  | Existing Licence Holder Address:<br>NOT APPLICABLE  |
| 7)       | Type of application: NEW OPERATING LICENCE   | 8)  | Operating Licence Number: NOTAVAILABLE  |
| 9)       | Vehicle Type: MINIBUS  | 10)   | 1 X 15 (SEATED) + 0 (STANDING)  |
| 11)      | Region: AMAJUBA  |   |   |
| 12.1     | 2100F51205S210057657 - NEWCASTLE TO VEREENIGING  |   |   |
|          | AND TURN LEFT TO ROAD R34 TURN RIGHT TO R103 AND TUR   | N LEFT TO R51 AND TO TURN LEF                                 | TO 34 KIRKLAND STREET AND TURN LEFT TO 31 ALLEN STREET<br>TURN RIGHT TO ROAD N3 AND TURN LEFT R54 TO VEREENIGING<br>T TO UNION STREET AND TURN LEFT TO BEACON FIELD ENTER TO  |
| 12.2     | 2100F571005R10057656 - NEWCASTLE TO FRANKFORT  |   |   |
|          |  | N LEFT TO R34 ENTE  | TO 34 KIRKLAND STREET AND TURN LEFT TO 31 ALLEN STREET<br>R WITH BACK STREET FRANKFORT WITH RIGHT AND TURN RIGHT<br>RN USING THE SAME ROUTE.  |
| 12.3     |  |   | 4 KIRKLAND STREET TURN LEFT TO 31 ALLEN STREET AND TURN<br>JRN RIGHT WITH CILLERS STREET TO APPROVED VREDE TAXI   |
| 12.4     | 2100F57207DR10057654 - NEWCASTLE TO MEMELSDORP<br>FROM NEWCASTLE TAXI RANK EXIT VOLTREKKER STREET TU<br>ROAD R34 TO MEMEL TURN RIGHT WITH EELIFEES STREET TC |   |   |
| 12.5     | 2100F58100MX10057650 - NEWCASTLE TO WITBANK  |   |   |
|          | ENTER VOLKRUST WITH LAINGSNEK STREET TO AMESFOORT  | N11 ENTER WITH SC<br>RN LEFT TO R39 TO B<br>IAL ROAD TO WITBA |   |
| 12.6     | STRAIGHT TO CHARLESTOWN ENTER LANGS NEL STREET AT  | D ALLEN STREET PRO<br>VOLKRUST PROCEEI<br>LONG R543 ENTER V   | DCEED STRAIGHT, TURN LEFT NEAR RTI OFFICE ROAD PROCEED<br>D STRAIGHT, TURN RIGHT AT DE KOCK STREET INTO R543,<br>AN REBECK STREET AT WAKKERSTROOM, TURN LEFT AT KRUGER  |
| 12.7     | 2100F58201I410057649 - NEWCASTLE TO PIET RETIET  |   |   |
|          |  | /ITH LAINGSNEK STR<br>UGER STREET AND T                       |   |
| 12.8     | ENTER TO VOLKRUST WITH LAINGSNEK TO AMEEFOORT N11 E<br>TO MARGEZON ENTER WITH R39 TURN RIGHT TO R17, TURN F  | ENTER WITH SCHEPI<br>RIGHT TO R39 TO BE                       | O R34 KIRKLAND STREET AND TURN LEFT TO 31 ALLEN STREET<br>NG STREET, TURN LEFT TO SYBRANDS VAN NIE KERK STREET R39<br>THAL TURN LEFT N17 ERMELO ROAD ENTER TO BETHAL<br>HT TO CLER STREET TO APPROVED TAXI RANK TO BETHAL AND |
| 12.9     | 2100F582026010057648 - NEWCASTLE TO ERMELO   |   |   |
|          | AND TURN LEFT TO JOIN N11 ROAD TO VOLKRUST ENTER TO  | VOLKRUST WITH LAI   | TO 34 KIRKLAND STREET AND TURN LEFT TO 31 ALLEN STREET<br>NGSNEK STREET AREMESFORT ENTER WITH N11 ROAD TO<br>FT TO ENNIS STREET AND TURN RIGHT TO NAUDE STREET TO   |
| 12.10    | FROM NEWCASTLE TAXI RANK EXIT WITH VOLTREKER STREE<br>LEFT TO N11 ROAD VOLKRUST ENTER TO VOLKRUST WITH LA  | INGNEK STREET, TU   | I KIRKLAND STREET AND TURN LEFT TO 31 ALLEN STREET, TURN<br>RN LEFT TO SAREL CILLIERS STREET AND TURN RIGHT INTO<br>FURN RIGHT TO LAINGSNEK STREET RETURNING USING THE SAME   |
| 12.11    |  |   |   |
|          | TURN LEFT TO JOIN N11 ROAD TO VOLKRUST ENTER TO VOLK<br>RIGHT TO DANPIENAAR STREET ROAD R23 ENTER TO STANDE  | RUST WITH LAINGSMERTON WITH BOTHA                             | STREET AND TURN RIGHT TO LOMBATH STREET AND TURN LEFT<br>A LUTHULI STREET AND TURN LEFT TO SEOKODIBENG ENTER TO   |
| 12.12    | FROM NEWCASTLE TAXI RANK EXIT WITH TERMINUS STREET   |   | KIRKLAND STREET AND TURN LEFT TO 31 ALLEN STREET AND JOIN<br>FOORT ENTER WITH SCHEDING STREET INTO APPROVED TAXI  |



LGKZNG48-2023-MAR

REGION: ALL

|  | 2202BR1205D010057666 - MADADENI TO GERMISTON<br>FROM MADADENI CHECKERS LEFT TO BEER WHOLESALE, TURN RIGHT BETWEEN SECTION 5 AND SECTION 2 TURN RIGHT TO MAJUBA COLLEGE<br>PASS MAGISTRATE OFFICE PROCEED TO TURN RIGHT AT INGAGANE RIVER PROCEED TO MATUKUZA ROBOT PROCEED STRAIGHT TO RAILWAY<br>STATION KARBOCHEM, TURN LEFT ENTER ROAD N11 AND TURN RIGHT INTO ALLEN STREET TO NEWCASTLE LEFT R34 RIGHT R103 RIGHT N3 RIGHT<br>M2 NORTH LEFT TO RAILWAY STREET GERMISTON TAXI RANK AND RETURN. |  |
|--|---|--|
|  | 2202BR7203BE10058246 - MADADENI TO QWAQWA<br>FROM NEWCASTLE TAXI RANK EXIT WITH VORTREKKER AND TURN LEFT 34 KIRKLAND STREET AND TURN LEFT TO 31 ALLEN STREET AND TURN<br>LEFT TO MEMEL ROAD R34 AND TURN LEFT ON THE GRAVEL ROAD R722 AND TURN RIGHT R N5 AND TURN RIGHT TO MAPOI STREET AND LEFT TO<br>QWAQWA TAXI RANK AND RETURN USING THE SAME ROUTE.   |  |

|           |  | <b>transport</b> Department: Transport Province of KwaZulu-Natal  |   | <b>GAZETTE</b><br>LGKZNG48-2023-MAR<br>REGION: ALL   |
|-----------|--|---|---|--|
| 1)        | Application Nur  | nber: APP0150971  | 2)  | Gazette Number: LGKZNG48-2023-MAR  |
| 3)        | Applicant: SC M<br>ID NO. 49121354<br>Association: ISI   |   | 4)  | Applicant Address:<br>N 585 GOQO STREET<br>UMLAZI T/SHIP<br>4031   |
| 5)        | Existing Licence<br>ID NO. NOT APP   | e Holder: NOT APPLICABLE<br>PLICABLE  | 6)  | Existing Licence Holder Address:<br>NOT APPLICABLE   |
| 7)        | Type of applicat   | tion: NEW OPERATING LICENCE   | 8)  | Operating Licence Number: LGKZN1103000430  |
| 9)<br>11) | Vehicle Type: M<br>Region: NINGIZ  |   | 10)   | 1 X 9-16 (SEATED) + 0 (STANDING)   |
| 12.1      | FROM ISIPINGO<br>LANE, LEFT INT<br>SYDNEY ROAD,<br>FIELD STREET,<br>PROCEED TO M<br>MARKET ROAD,<br>AVENUE, LEFT I<br>ALTERNATE: FF<br>TOYOTA MAIN C<br>DRIVE, TURN AF | D OLD MAIN ROAD, RIGHT INTO PROSPECTION RO.<br>INTO WARWICK AVENUE, RIGHT WEST STREET TO<br>RIGHT INTO COMMERCIAL ROAD. LEFT INTO ALIWA<br>ARKET ROAD: RANK 49- OFFLOAD.1.1. RETURN RO<br>PROCEED TO JOIN M4, LEFT N2, RIGHT INTO PROS<br>NTO ISIPINGO TAXI RANK.1.2.<br>ROM ISIPINGO TAXI RANK, ALEXANDRA AVENUE PR<br>GATE, PROCEED ON PROSPECTON ROAD, LEFT INT<br>SOUND AT SAPREF REFINERY GATES, AND PROCE | AD (R102). LEFT IN<br>) THEATRE LANE "A<br>L STREET, LEFT I<br>DUTEDURBAN TO I<br>SPECTON ROAD (I<br>ROCEED AS PER F<br>O JOYNER ROAD<br>ED ON REFINERY | R AVENUE TURN LEFT INTO THOMAS LANE. RIGHT INTO CHURCH<br>ITO N2, LEFT INTO M4, LEFT INTO MOORE ROAD, RIGHT INTO<br>TAXI RANK (2) OR PROCEED ALONG WEST STREET, LEFT INTO<br>INTO ORDINANCE ROAD, STRAIGHT INTO LEOPOLD STREET,<br>SIPINGO FROM RANK 49 ON MARKET ROAD PROCEED ON<br>R102), LEFT INTO OLD MAIN ROAD, RIGHT INTO ALEXANDRA<br>ROUTE ONE TO TAXI RANK ON PROSPECTON ROAD OUTSIDE<br>, LEFT INTO THE EAST AVENUE ROAD. RIGHT INTO REFINERY<br>DRIVE. RIGHT INTO THE EAST AVENUE, RIGHT INTO<br>AND RETURN ALONG THE SAME ROUTE TO ISIPINGO TAXI |
|           | RANK1.3.<br>RETURN ROUT  |   | ATRE LANE, LEFT   | INTO WEST STREET, LEFT INTO FIELD STREET, LEFT INTO  |

|      |   | <b>transport</b> Department: Transport Province of KwaZulu-Natal   |   | <b>GAZETTE</b><br>LGKZNG48-2023-MAR<br>REGION: ALL   |
|------|---|--|---|--|
| 1)   | Application Nun   | nber: APP0151069   | 2)  | Gazette Number: LGKZNG48-2023-MAR  |
| 3)   | Applicant: MR X<br>D NO. 58041805<br>Association: BA  |  | 4)  | Applicant Address:<br>P.O BOX 840<br>MARGATE<br>4275   |
|      | Existing Licence<br>ID NO. NOT APP  | e Holder: NOT APPLICABLE<br>PLICABLE   | 6)  | Existing Licence Holder Address:<br>NOT APPLICABLE   |
| 7) - | Type of applicat  | ion: NEW OPERATING LICENCE   | 8)  | Operating Licence Number: NOTAVAILABLE   |
|      | Vehicle Type: M   | INIBUS   | 10)   | 1 X 15 (SEATED) + 0 (STANDING)   |
|      | Region: UGU-O   | GWINI  |   |  |
| 12.1 | 2206FG21008S1   | 0055171 - PORT EDWARD TO PORT SHEPSTONE  |   |  |
|      | DRIVE - GOLDEN<br>SEA PROCEED N<br>WITH MARINE D<br>MCDONALDS FA<br>INTERSECTION,<br>SHEPSTONE, TU  | N MOON, DROP OFF IN MARINE DRIVE - UVONGO BUS STOF<br>WARINE DRIVE R61 TOWARDS SHELLY BEACH, STOP AT AB<br>RIVE, STOP AND PICK UP IN MARINE DRIVE (OLD DRIVE-IN)<br>RM, STOP AND DROP OFF AT PORT SHEPSTONE TECHNIK<br>TURN LEFT IN BAZELY ROAD, TURN LEFT IN CONNER STR<br>JRN LEFT IN RYDER STREET ACROSS NELSON MANDELA D | P UVONG<br>RIE SPIE<br>, PROCE<br>ON PROC<br>EET, TUR | CEED WITH THE R61 - TURN RIGHT AT QUARRY ROAD<br>IN RIGHT IN MCARTHUR STREET, TURN RIGHT IN DENNIS   |
| 12.2 | 2 2206FG22067A00194261 - PORT EDWARD TO PORT SHEPSTONE<br>FROM PORT EDWARD TAXI RANK TURN RIGHT TO THE ROBOT, AT THE ROBOT TURN LEFT TO R61 AND PROCEED WITH R61 TOWARDS MUNSTER<br>PICK UP AND DROP OFF AT MUNSTER, PROCEED TO TRAFALGAR PICK UP AND DROP OFF AND PROCEED TOWARDS SAN LAMEER PICK UP AND<br>DROP OFF MARINA BEACH PROCEED TOWARDS SOUTHBROOM BUS STOP PICK UP AND DROP. PROCEED STRAIGHT WITH R61, TURN LEFT TO<br>ALFORD ROAD AND TURN RIGHT WITH ALFORD TO R620, PROCEED WITH R620 MARINE DRIVE TO MANABA PICK UP AND DROP OFF AT MANABA BUS<br>STOP, PROCEED WITH MARINE DRIVE UVONGO PICK UP AND DROP OFF UVONGO BUS STOP, PROCEED TO ST MICHAELS PICK UP AND DROP OFF<br>AT ST MICHAELS, PROCEED TO SHELLY BEACH STOP AT ABRI SPIES PICK UP AND DROP OFF, PROCEED WITH MARINE DRIVE TOWARDS MC<br>DONALDS FARM STOP AND DROP OFF PORT SHEPSTONE TECHNIKON PROCEED WITH R61 TURN RIGHT AT QUARRY ROAD INTERSECTION TURN<br>LEFT IN BAZLEY ROAD TURN LEFT INTO CORNNER ROAD TURN RIGHT IN MC ARTHUR STREET TURN RIGHT IN DENNIS SHEPSTONE TURN LEFT IN<br>RYDER STREET ACROSS NELSON MANDELA INTO PORT SHEPSTONE TAXI RANK SAME ROUTE BACK TO PORT EDWARD.(CHANGE OF STARTING<br>POINT) AS PER THE DECISION OF THE BOARD. |  |   |  |
| 12.3 | FROM MARGATE<br>ROAD,PROCEED<br>EDWARD,PICK U<br>THE R620 TOWA  | ) WITH TOLL THROUGH SOUTHBHROOM,PICK UP AND DRO<br>JP AND DROPOFF AT SAN LAMEER,PROCEED ON THE R620  | P OFF SO<br>TOWARI                                    | OL,TURN RIGHT ALFORD AVENUE 61 - TURN LEFT R61 TOLL<br>DUTHBROOM,PROCEED ALONG R620 TOWARDS PORT<br>DS TRAFALGAR,PICK AND DROP OFF AT TRAFALGAR PROCEED ON<br>N THE R620 PICK UP AND DROP OFF AT IZINGOLWENI TURN      |
| 12.4 | FROM BRAEMAF<br>IZINGOLWENI, T<br>ROAD- ENKOME<br>PROCEED TO B/   | NI TOWARDS NZIMANDE, PROCEED ALONG PASS ENTABEI  | RAEMAR<br>ENKONEI<br>NI SCHOO<br>/ARD PRO             | ROAD, PROCEED ALONG BRAEMAR ROAD TOWARDS<br>II STORE-DROP OFF AND PICK UP, PROCEED ALONG GRAVEL  |
| 12.5 | FROM PORT ED<br>BEACH, TURN LI<br>TURN RIGHT INT  | EFT TOWARDS IZINGOLWENI, NZIMAKWE ROAD - TAR ROAI  | D PROCE   | D R61 TOLL TOWARDS MARGATE, PROCEED R61 PAST PALM<br>ED TO THE OLD MUNSTER ROAD – MUNSTER SHOPPING CENTRE,<br>DROP OFF AT GATE STORE, TONGASI ROAD D1097,TURN RIGHT<br>ET EDWARD TAXI RANK.                            |
| 12.6 | 2206FG220BGG0   | 00194259 - PORT EDWARD TO WOZA / NZIMAKWE ROUTE.   |   |  |
|      | TURN LEFT TOW   | VARDS IZINGOLWENI. NZIMAKWE ROADTARR ROAD, PRO   | OCEED TO  | R61 TOLL TOWARDS MARGATE, PROCEED R61 PALM BEACH,<br>D MUNSTER ROAD ?MUNSTER SHOPPING CENTRE, TURN RIGHT<br>IT GATE STORE, THONGASI ROAD D1097, TURN RIGHT D0861-<br>VARD TAXI RANK.                                   |
| 12.7 | 2206FG220BGG0   | 00194260 - PORT EDWARD - XOLO/ GCILIMA ROUTE   |   |  |
|      | FROM PORT EDWARD / XOLO/ GCILIMA ROUTEPORT EDWARD TAXI RANK TOWARDS XOLO ROUTE TRIBAL AREA, PORT EDWARD/ IZINGOLWENI TARR<br>ROAD, TURN RIGHT PENDUKA TOWARDS GCILIMA AND MARGATE TAXI RANK, PROCEED WITH GRAVEL ROAD PENDUKA MANZAMHLOPHE GRAVEL<br>ROAD, PROCEED PASS JABULANI STORE D1995 GRAVEL XOLO SERVICE GRAVEL ROAD, PROCEED ALONG TOWARDS GCILIMA, KWA MKHIZE STORE ?<br>DROP OFF AND PICK UP, TURN LEFT TO D1992 NKOTHANENI, TURN AROUND AT NKOTHANENI/THUTHUKA TAXI RANK, TURN RIGHT OKHUSHWINI<br>GRAVEL ROAD, THOKOTHE ROAD SERVICE DELIHLAZO TAXI RANK, TURN AROUND SAME BACK.   |  |   |  |
| 12.8 | FROM PORT ED<br>PICK UP AND DF<br>DROP OFF MAR<br>ALFORD ROAD   | ROP OFF AT MUNSTER, PROCEED TO TRAFALGAR PICK UP<br>INA BEACH PROCEED TOWARDS SOUTHBROOM BUS STOP<br>AND TURN RIGHT WITH ALFORD TO R620, PROCEED WITH F  | AND DRO<br>P PICK UI<br>R620 TO I                     |  |
| 12.9 | STARTING POIN<br>IZINGOLWENI, T<br>ROAD – ENKONE<br>PROCEED TO BE   | URN RIGHT- GRAVEL ROAD BREAMER /NZIMAKWE ROAD, E<br>ENI TOWARDS NZIMAKWE, PROCEED ALONG, PASS ENTAE  | LEFT INT<br>ENKONEN<br>BENI SCH<br>DWARD,             | O BREAMER ROAD. PROCEED ALONG BREAMER ROAD TOWARDS<br>II STORE- DROP OFF AND PICK UP, PROCEED ALONG GRAVEL<br>OOL, PROCEED SOMPISI STORE, TURN LEFT D861 TO WOZA,<br>PROCEED PASS THONGASI SCHOOL, THONGASI TAXI RANK, |



LGKZNG48-2023-MAR

**REGION: ALL** 

KZPRERC2807320 - PORT EDWARD TO WOZA (ALTERNATIVE ROUTE) FROM WOZA NKONENI SPORTS FIELD PROCEED TO WOZA PICK AND DROP OFF KWANDELU, PROCEED TO MSINSINI PICK AND DROP OFF, PROCEED ALONG D0861 TURN LEFT P69 DROP OFF KWAMHAMBULA, TURN RIGHT D1097, PROCEED ALONG PICK AND DROP AT THONGATHI BUS STOP, TURN RIGHT INTO R61, PROCEED TO LEISURE BAY PICK AND DROP, THEN PROCEED TO PORT EDWARD AT THE ROBOT TURN RIGHT TO IZINGOLWENI AND TURN LEFT TO PORT EDWARD TAXI RANK AND RETURN BACK USING THE SAME ROUTE.

|          |   | transport<br>Department:<br>Transport   |  | GAZETTE<br>LGKZNG48-2023-MAR<br>REGION: ALL  |
|----------|---|---|--|--|
|          | ASSAULTING SAULT  | Province of KwaZulu-Natal   |  |  |
| 1)<br>3) | Applicant: MG N<br>ID NO. 73051654  |   | 2)<br>4)   | Gazette Number: LGKZNG48-2023-MAR<br>Applicant Address:<br>WARD 12<br>NDAYIKAZI AREA<br>UMZUMBE<br>HIBBERDENE<br>4220  |
| 5)       | Existing Licence<br>ID NO. NOT APP  | 9 Holder: NOT APPLICABLE<br>LICABLE   | 6)   | Existing Licence Holder Address:<br>NOT APPLICABLE   |
| 7)       | Type of applicat  | ion: NEW OPERATING LICENCE  | 8)   | Operating Licence Number: NOTAVAILABLE   |
| 9)       | Vehicle Type: M   | INIBUS  | 10)  | 1 X 15 (SEATED) + 0 (STANDING)   |
| 11)      | Region: UGU-O   | GWINI   |  |  |
| 12.1     |   | 0049099 - MTWALUME TO DURBAN METRO  |  |  |
|          | MOORE ROAD C  |   | ETNA LANE A  | IG THE N2, INTO M4 (ALBERT LUTHULI FREEWAY), LEFT INTO<br>IND PROCEED TO AN APPROVED TAXI RANK AT THE CORNER OF  |
| 12.2     | STREET, RIGHT<br>AS DESCRIBED   |   |  | NGATE ROAD, LEFT INTO WARWICK AVENUE, RIGHT INTO ALICE<br>UTHULI FREEWAY) ALONG THE M4, INTO THE M2 AND PROCEED  |
| 12.3     | RANK (DROP AM<br>INTO REYNOLD<br>OR<br>ALONG MAIN RC<br>OR<br>ALONG MARBUF<br>RETURN JOURN<br>ALONG NELSON<br>AND INTO ISIPO<br>OR<br>LEFT INTO ISIPO<br>OR<br>FROM MTWALUI<br>BAISLY STREET<br>ROUTE INTO RE | ID PICK UP) LEFT INTO PORT SHEPSTONE OLD MAIN R<br>STREET, LEFT INTO NELSON MANDELA AVENUE, RIGH<br>DAD, RIGHT INTO ANGLICAN CHURCH ROAD, LEFT INTO<br>RGH ROAD INTO INDUSTRIAL AREA, DROP AND PICK AI<br>EY<br>MANDELA AVENUE RIGHT INTO REYNOLD STREET, LE<br>FU OLD MAIN ROAD TO UMZUMBE MAGESTERIAL DIST<br>DFU ROAD TO MABHELENI SHAYA MOYA TAXI RANK, DI<br>ME TAXI RANK ALONG KWAHLONGWA TRIBAL AUTHOR<br>, LEFT INTO CONNOR STREET ALONG RIGHT INTO REY | OAD, TURN R<br>IT INTO PORT<br>D NELSON MA<br>ND RETURN II<br>EFT INTO ACK<br>RICT COURT<br>ROP AND PICI<br>NOLD STREE | NDELA AVENUE, RIGHT INTO PORT SHEPSTONE TAXI RANK.<br>NTO PORT SHEPSTONE TAXI RANK ALONG THE SAME ROUTE.<br>EN STREET LEFT INTO DURBAN OLD MAIN ROAD TO HIBBERDENE<br>AT TURTON INTO MTWALUME TAXI RANK.   |
|          | ALONG ISIPOFU<br>STORE PICK AN<br>TRIBAL AUTHOR<br>-OR-<br>ALONG KWAHLC<br>LEFT TURN INTO<br>RETURN JOURN   | ROAD P73 ALONG LEFT TURN INTO PEAKSTONE D895<br>D DROP BACK TO MORRISONS CLINIC TAXI RANK D949<br>ITY TO HIBBERDENE.<br>INGWA TRIBAL AUTHORITY ROAD RIGHT TURN INTO P<br>O CONNOR STREET ALONG RIGHT TURN TO REYNOLD  | ORT SHEPST   | T TURN MSWILIII D946, ALONG RETURN FROM KWAHLONGWA<br>INTO ETSHENI D950 PICK AND DROP ALONG KWAHLONGWA<br>ONE OLD MAIN ROAD RIGHT TURN INTO BAISLY STREET ALONG<br>NG LEFT TURN TO PORT SHEPSTONE TAXI RANK.   |
| 12.4     |   | 1001ES AS ABOVE. ALL LOCAL ROUTES DROP AND PI<br>1047687 - MTWALUME TO HIBBERDENE   | ICK UP5.   |  |
|          |   | JME TAXI RANK TO HIBBERDENE LEFT TURN INTO UMZ<br>AY ALONG LEFT TURN INTO HIBBERDENE SPAR TAXI F  |  | AIN ROAD, RIGHT TURN INTO MTWALUME STATION 79 RIGHT TURN   |
| 12.5     | -   | 0049101 - MTWALUME TO UMZINTO   |  |  |
|          | INTO IFAFA BEA<br>ALONG R104 WE<br>OR<br>FROM MTWALU<br>UMZINTO MAIN 1<br>OR<br>RIGHT INTO PAF<br>PROCEED ALON<br>RETURN JOURN<br>ALONG MAIN RC<br>INTO N2 FREEW  | CH, NO R84 (DROP AND PICK UP) AND RETURN TO N2<br>EST, RIGHT INTO UMZINTO AND PROCEED TO UMZINTO<br>ME TAXI RANK LEFT INTO AND ALONG UMZINTO OLD M<br>ROAD AND PROCEED RIGHT INTO UMZINTO TAXI RANK<br>RK RYNIE OLD MAIN ROAD AND PROCEED TO SCOTTBU<br>IG THE SAME ROUTE TO UMZINTO.<br>EY:<br>JAD, R104 FROM UMZINTO, LEFT INTO PARK RYNIE RO   | FREEWAY, AL<br>D TAXI RANK.<br>IAIN ROAD, LE<br>(.<br>JRGH HOSPIT<br>AD RIGHT INT                                      | T INTO MTWALUME STATION, NO 79, LEFT INTO N2 FREEWAY, LEFT<br>ONG N2, LEFT INTO PARK RYNIE AND PROCEED TO UMZINTO<br>EFT INTO ESPERANZA MAIN ROAD TO UMZINTO, RIGHT INTO<br>TAL, RIGHT TURN INTO SCOTTBURGH TAXI RANK, DROP OFF, AND<br>TO N2 FREEWAY, LEFT INTO IFAFA BEACH, R84 DROP AND RETURN<br>IDE OF MTWALUME R79 LEFT INTO PORT SHESPTONE OLD MAIN |
|          | OR  | TAXI RANK ALONG MAIN ROAD RIGHT TURN INTO HIB   | BERDENE OL   | D MAIN RIGHT INTO MTWALUME TAXI RANK.  |

|      |   | <b>transport</b> Department: Transport Province of KwaZulu-Natal | <b>GAZETTE</b><br>LGKZNG48-2023-MAR<br>REGION: ALL  |  |  |  |  |
|------|---|--|---|--|--|--|--|
| 12.6 | 2206LS22066V1   | 0047685 - MTWALUME TO UMZINTO                                    |   |  |  |  |  |
|      | IFAFA BEACH N   |  | T TURN INTO MTWALUME STATION NO.79, LEFT TURN INTO N2 FREEWAY LEFT TURN INTO<br>WAY ALONG LEFT TURN INTO PARK RYNIE UMZINTO 104 ALONG WEST OF PARK RYNIE TO<br>NTO UMZINTO TAXI RANK. |  |  |  |  |
|      | -OR-  | -OR-   |   |  |  |  |  |
|      | FROM MTWALUME TAXI RANK LEFT TURN INTO UMZINTO OLD MAIN ROAD ALONG LEFT TURN INTO ESPERANZA MAIN ROAD TO UMZINTO ALONG<br>RIGHT INTO UMZINTO MAIN ROAD ALONG RIGHT TURN INTO UMZINTO TAXI RANK OR RIGHT TURN INTO PARK RYNIE OLD MAIN ROAD ALONG<br>SCOTTBURGH HOSPITAL RIGHT TURN INTO SCOTTBURGH HOSPITAL RIGHT TURN INTO SCOTTBURGH TAXI RANK DROP OFF OR ALONG<br>PENNINGTON DROP OFF RENISHAW STATION BACK TO UMZINTO TAXI RANK. |  |   |  |  |  |  |
|      | RETURN JOURNEY<br>ALONG MAIN ROAD UMZINTO LEFT TURN INTO PARK RYNIE ROAD RIGHT TURN INTO N2 FREEWAY ALONG LEFT TURN INTO IFAFA BEACH 84 DROP<br>BACK INTO N2 FREEWAY LEFT TURN INTO UMZUMBE RIGHT TURN ALONG MTWALUME 79 LEFT TURN INTO PORT SHEPSTONE OLD MAIN ROAD<br>ALONG RIGHT TURN INTO MTWALUME TAXI RANK.   |  |   |  |  |  |  |
|      | -OR-  |  |   |  |  |  |  |
|      | RETURN FROM<br>RANK.  | UMZINTO TAXI RANK ALONG MAIN ROAD RI                             | GHT TURN INTO HIBBERDENE OLD MAIN ROAD ALONG RIGHT TURNS MTWALUME TAXI  |  |  |  |  |
| 12.7 | 2206LS22067A1   | 0047684 - MTWALUME TO PORT SHEPSTONE                             |   |  |  |  |  |
|      | 1.2 FROM MTWALUME TAXI RANK, ALONG OLD MAIN ROAD PORT SHEPSTONE AND HIBBERDENE TURN LEFT INTO HIBBERDENE SPAR TAXI RANK<br>DROP AND PICK UP THEN TURN LEFT INTO PORT SHEPSTONE OLD MAIN ROAD ALONG RIGHT TURN INTO BAISLY STREET RIGHT TURN INTO CONNOR<br>STREET ALONG LEFT TURN INTO REYNOLD STREET ALONG LEFT TURN INTO NELSON MANDELA AVENUE ALONG RIGHT TURN INTO PORT<br>SHEPSTONE TAXI RANK.                                   |  |   |  |  |  |  |
|      | -OR-  |  |   |  |  |  |  |
|      |   |  | RCH ROAD ALONG LEFT TURN INTO NELSON MANDELA AVENUE ALONG RIGHT TURN INTO<br>D INTO FACTORIES DROP AND PICK BACK INTO PORT SHEPSTONETAXI RANK.  |  |  |  |  |

|          |  | <b>transport</b> Department: Transport  |  | GAZETTE<br>LGKZNG48-2023-MAR<br>REGION: ALL   |
|----------|--|---|--|---|
|          | State  | Province of KwaZulu-Natal   |  |   |
| 1)<br>3) | Applicant: MG N<br>ID NO. 73051654   |   | 2)<br>4)   | Gazette Number: LGKZNG48-2023-MAR<br>Applicant Address:<br>WARD 12<br>NDAYIKAZI AREA<br>UMZUMBE<br>HIBBERDENE<br>4220   |
| 5)       | Existing Licence<br>ID NO. NOT APP   | 9 Holder: NOT APPLICABLE<br>LICABLE   | 6)   | Existing Licence Holder Address:<br>NOT APPLICABLE  |
| 7)       | Type of applicat   | ion: NEW OPERATING LICENCE  | 8)   | Operating Licence Number: NOTAVAILABLE  |
| 9)       | Vehicle Type: M  | INIBUS  | 10)  | 1 X 15 (SEATED) + 0 (STANDING)  |
| 11)      | Region: UGU-O  | <u>GWINI</u>  |  |   |
| 12.1     | 22064C21004R10   | 0049099 - MTWALUME TO DURBAN METRO  |  |   |
|          | MOORE ROAD C   |   | ETNA LANE A  | IG THE N2, INTO M4 (ALBERT LUTHULI FREEWAY), LEFT INTO<br>IND PROCEED TO AN APPROVED TAXI RANK AT THE CORNER OF   |
|          | STREET, RIGHT<br>AS DESCRIBED  | INTO MARKET ROAD, LEFT INTO MOORE ROAD, INTO<br>N 1, TO THE MTWALUME TAXI RANK.   |  | NGATE ROAD, LEFT INTO WARWICK AVENUE, RIGHT INTO ALICE<br>UTHULI FREEWAY) ALONG THE M4, INTO THE M2 AND PROCEED   |
| 12.2     | FROM MTWALUI<br>RANK (DROP AN<br>INTO REYNOLD<br>OR<br>ALONG MAIN RC<br>OR<br>ALONG MARBUF<br>RETURN JOURN<br>ALONG MARBUF<br>RETURN JOURN<br>AND INTO ISIPO<br>OR<br>LEFT INTO ISIPO<br>OR<br>FROM MTWALUI<br>BAISLY STREET<br>ROUTE INTO RE<br>22064C22063U00<br>ALONG ISIPOFU | D PICK UP) LÉFT INTÓ PORT SHEPSTONE OLD MAIN P<br>STREET, LEFT INTÓ NELSON MANDELA AVENUE, RIGH<br>MAD, RIGHT INTO ANGLICAN CHURCH ROAD, LEFT INT<br>RGH ROAD INTO INDUSTRIAL AREA, DROP AND PICK A<br>EY<br>MANDELA AVENUE RIGHT INTO REYNOLD STREET, L<br>FU OLD MAIN ROAD TO UMZUMBE MAGESTERIAL DIST<br>OFU ROAD TO MABHELENI SHAYA MOYA TAXI RANK, D<br>ME TAXI RANK ALONG KWAHLONGWA TRIBAL AUTHOR<br>LEFT INTO CONNOR STREET ALONG RIGHT INTO RE<br>VERSE. | ROAD, TURN R<br>HT INTO PORT<br>O NELSON MA<br>ND RETURN II<br>EFT INTO ACK<br>FRICT COURT<br>ROP AND PICI<br>RITY ROAD, RI<br>YNOLD STREE<br>IBE<br>5, ALONG LEFT | NDELA AVENUE, RIGHT INTO PORT SHEPSTONE TAXI RANK.<br>NTO PORT SHEPSTONE TAXI RANK ALONG THE SAME ROUTE.<br>EN STREET LEFT INTO DURBAN OLD MAIN ROAD TO HIBBERDENE<br>AT TURTON INTO MTWALUME TAXI RANK.  |
| 12.4     | TRIBAL AUTHOR<br>-OR-<br>ALONG KWAHLO<br>LEFT TURN INTO<br>RETURN JOURN<br>USE THE SAME  | ITY TO HIBBERDENE.<br>INGWA TRIBAL AUTHORITY ROAD RIGHT TURN INTO F<br>O CONNOR STREET ALONG RIGHT TURN TO REYNOLD  | PORT SHEPST  | ONE OLD MAIN ROAD RIGHT TURN INTO BAISLY STREET ALONG   |
|          |  | IME TAXI RANK TO HIBBERDENE LEFT TURN INTO UM<br>AY ALONG LEFT TURN INTO HIBBERDENE SPAR TAXI   |  | AIN ROAD, RIGHT TURN INTO MTWALUME STATION 79 RIGHT TURN  |
| 12.5     | FROM MTWALUI<br>INTO IFAFA BEA<br>ALONG R104 WE<br>OR<br>FROM MTWALUI<br>UMZINTO MAIN I<br>OR<br>RIGHT INTO PAF<br>PROCEED ALON<br>RETURN JOURN<br>ALONG MAIN RC<br>INTO NZ FREEW  | CH, NO R84 (DROP AND PICK UP) AND RETURN TO N2<br>(ST, RIGHT INTO UMZINTO AND PROCEED TO UMZINT<br>ME TAXI RANK LEFT INTO AND ALONG UMZINTO OLD N<br>ROAD AND PROCEED RIGHT INTO UMZINTO TAXI RAN<br>RK RYNIE OLD MAIN ROAD AND PROCEED TO SCOTTB<br>G THE SAME ROUTE TO UMZINTO.<br>EY:<br>AD, R104 FROM UMZINTO, LEFT INTO PARK RYNIE RC  | FREEWAY, AL<br>O TAXI RANK.<br>MAIN ROAD, LE<br>K.<br>URGH HOSPIT  | T INTO MTWALUME STATION, NO 79, LEFT INTO N2 FREEWAY, LEFT<br>ONG N2, LEFT INTO PARK RYNIE AND PROCEED TO UMZINTO<br>EFT INTO ESPERANZA MAIN ROAD TO UMZINTO, RIGHT INTO<br>TAL, RIGHT TURN INTO SCOTTBURGH TAXI RANK, DROP OFF, AND<br>O N2 FREEWAY, LEFT INTO IFAFA BEACH, R84 DROP AND RETURN<br>IDE OF MTWALUME R79 LEFT INTO PORT SHESPTONE OLD MAIN |
|          |  | TAXI RANK ALONG MAIN ROAD RIGHT TURN INTO HIE   | BERDENE OLI  | D MAIN RIGHT INTO MTWALUME TAXI RANK.   |

|      |   | <b>transport</b> Department: Transport Province of KwaZulu-Natal | GAZETTE<br>LGKZNG48-2023-MAR<br>REGION: ALL   |  |  |  |
|------|---|--|---|--|--|--|
| 12.6 | 2206LS22066V10  | 0047685 - MTWALUME TO UMZINTO                                    |   |  |  |  |
|      | IFAFA BEACH N   |  | JRN INTO MTWALUME STATION NO.79,LEFT TURN INTO N2 FREEWAY LEFT TURN INTO<br>( ALONG LEFT TURN INTO PARK RYNIE UMZINTO 104 ALONG WEST OF PARK RYNIE TO<br>) UMZINTO TAXI RANK. |  |  |  |
|      | -OR-  |  |   |  |  |  |
|      | FROM MTWALUME TAXI RANK LEFT TURN INTO UMZINTO OLD MAIN ROAD ALONG LEFT TURN INTO ESPERANZA MAIN ROAD TO UMZINTO ALONG<br>RIGHT INTO UMZINTO MAIN ROAD ALONG RIGHT TURN INTO UMZINTO TAXI RANK OR RIGHT TURN INTO PARK RYNIE OLD MAIN ROAD ALONG<br>SCOTTBURGH HOSPITAL RIGHT TURN INTO SCOTTBURGH HOSPITAL RIGHT TURN INTO SCOTTBURGH TAXI RANK DROP OFF OR ALONG<br>PENNINGTON DROP OFF RENISHAW STATION BACK TO UMZINTO TAXI RANK. |  |   |  |  |  |
|      | RETURN JOURNEY<br>ALONG MAIN ROAD UMZINTO LEFT TURN INTO PARK RYNIE ROAD RIGHT TURN INTO N2 FREEWAY ALONG LEFT TURN INTO IFAFA BEACH 84 DROP<br>BACK INTO N2 FREEWAY LEFT TURN INTO UMZUMBE RIGHT TURN ALONG MTWALUME 79 LEFT TURN INTO PORT SHEPSTONE OLD MAIN ROAD<br>ALONG RIGHT TURN INTO MTWALUME TAXI RANK.   |  |   |  |  |  |
|      | -OR-  |  |   |  |  |  |
|      | RETURN FROM<br>RANK.  | UMZINTO TAXI RANK ALONG MAIN ROAD RIGH                           | TURN INTO HIBBERDENE OLD MAIN ROAD ALONG RIGHT TURNS MTWALUME TAXI  |  |  |  |
| 12.7 | 2206LS22067A10  | 0047684 - MTWALUME TO PORT SHEPSTONE                             |   |  |  |  |
|      | 1.2 FROM MTWALUME TAXI RANK, ALONG OLD MAIN ROAD PORT SHEPSTONE AND HIBBERDENE TURN LEFT INTO HIBBERDENE SPAR TAXI RANK<br>DROP AND PICK UP THEN TURN LEFT INTO PORT SHEPSTONE OLD MAIN ROAD ALONG RIGHT TURN INTO BAISLY STREET RIGHT TURN INTO CONNOR<br>STREET ALONG LEFT TURN INTO REYNOLD STREET ALONG LEFT TURN INTO NELSON MANDELA AVENUE ALONG RIGHT TURN INTO PORT<br>SHEPSTONE TAXI RANK.                                   |  |   |  |  |  |
|      | -OR-  |  |   |  |  |  |
|      |   |  | H ROAD ALONG LEFT TURN INTO NELSON MANDELA AVENUE ALONG RIGHT TURN INTO<br>ITO FACTORIES DROP AND PICK BACK INTO PORT SHEPSTONETAXI RANK.                                     |  |  |  |

|      | transport         Department:         Transport         Province of KwaZulu-Natal   |   | GAZETTE<br>LGKZNG48-2023-MAR<br>REGION: ALL   |
|------|---|---|---|
| 1)   | Application Number: APP0151076  | 2)  | Gazette Number: LGKZNG48-2023-MAR   |
| 3)   | Applicant: MG NGWAZI<br>ID NO. 7305165449089<br>Association: MTWALUME TAXI ASSOCIATION  | 4)  | Applicant Address:<br>WARD 12<br>NDAYIKAZI AREA<br>UMZUMBE<br>HIBBERDENE<br>4220                                  |
| 5)   | Existing Licence Holder: NOT APPLICABLE<br>ID NO. NOT APPLICABLE  | 6)  | Existing Licence Holder Address:<br>NOT APPLICABLE  |
| 7)   | Type of application: NEW OPERATING LICENCE  | 8)  | Operating Licence Number: NOTAVAILABLE  |
| 9)   | Vehicle Type: MINIBUS   | 10)   | 1 X 15 (SEATED) + 0 (STANDING)  |
| 11)  | Region: UGU-OGWINI  |   |   |
| 12.1 | 22064C21004R10049099 - MTWALUME TO DURBAN METRO   |   |   |
|      | FROM MTWALUME TAXI RANK, TURTON, ALONG ISIPOFU ROA<br>MOORE ROAD OFF-RAMP, RIGHT INTO WARWICK AVENUE, LE<br>CANONGATE ROAD AND WARWICK AVENUE AND RETURN AS                   | EFT INTO ETNA LANE A  | IG THE N2, INTO M4 (ALBERT LUTHULI FREEWAY), LEFT INTO<br>IND PROCEED TO AN APPROVED TAXI RANK AT THE CORNER OF   |
|      |   |   | NGATE ROAD, LEFT INTO WARWICK AVENUE, RIGHT INTO ALICE<br>UTHULI FREEWAY) ALONG THE M4, INTO THE M2 AND PROCEED   |
| 12.2 | 22064C2100HE00049100 - MTWALUME TO PORT SHEPSTONE   |   |   |
|      | RANK (DROP AND PICK UP) LEFT INTO PORT SHEPSTONE OLI<br>INTO REYNOLD STREET, LEFT INTO NELSON MANDELA AVEN<br>OR<br>ALONG MAIN ROAD, RIGHT INTO ANGLICAN CHURCH ROAD, L<br>OR | D MAIN ROAD, TURN R<br>UE, RIGHT INTO PORT<br>.EFT INTO NELSON MA | NDELA AVENUE, RIGHT INTO PORT SHEPSTONE TAXI RANK.  |
|      | ALONG MARBURGH ROAD INTO INDUSTRIAL AREA, DROP AND  | D PICK AND RETURN I   | NTO PORT SHEPSTONE TAXI RANK ALONG THE SAME ROUTE.  |
|      | RETURN JOURNEY<br>ALONG NELSON MANDELA AVENUE RIGHT INTO REYNOLD ST<br>AND INTO ISIPOFU OLD MAIN ROAD TO UMZUMBE MAGESTEF<br>OR   |   | EN STREET LEFT INTO DURBAN OLD MAIN ROAD TO HIBBERDENE<br>AT TURTON INTO MTWALUME TAXI RANK.                      |
|      | LEFT INTO ISIPOFU ROAD TO MABHELENI SHAYA MOYA TAXI<br>OR   | RANK, DROP AND PIC  | K UP, AND RETURN TO MTWALUME TAXI RANK.   |
|      | FROM MTWALUME TAXI RANK ALONG KWAHLONGWA TRIBAL   |   | GHT INTO PORT SHEPSTONE OLD MAIN ROAD, RIGHT INTO<br>TINTO PORT SHEPSTONE TAXI RANK AND RETURN ALONG SAME         |
| 12.3 | 22064C22063U00047688 - 1.7 FROM MTWALUME TAXI RANK TC   | D UMZUMBE   |   |
|      | ALONG ISIPOFU ROAD P73 ALONG LEFT TURN INTO PEAKSTC<br>STORE PICK AND DROP BACK TO MORRISONS CLINIC TAXI R/<br>TRIBAL AUTHORITY TO HIBBERDENE.<br>-OR-                        | DNE D895, ALONG LEF<br>ANK D949 LEFT TURN                         | T TURN MSWILILI D946, ALONG RETURN FROM KWAHLONGWA<br>INTO ETSHENI D950 PICK AND DROP ALONG KWAHLONGWA            |
|      | ALONG KWAHLONGWA TRIBAL AUTHORITY ROAD RIGHT TUR<br>LEFT TURN INTO CONNOR STREET ALONG RIGHT TURN TO R<br>RETURN JOURNEY  |   | ONE OLD MAIN ROAD RIGHT TURN INTO BAISLY STREET ALONG<br>NG LEFT TURN TO PORT SHEPSTONE TAXI RANK.                |
|      | USE THE SAME ROUTES AS ABOVE. ALL LOCAL ROUTES DRO  | P AND PICK UPS.   |   |
| 12.4 | 22064C22063V00047687 - MTWALUME TO HIBBERDENE   |   |   |
| 12.5 | INTO N2 FREEWAY ALONG LEFT TURN INTO HIBBERDENE SP/   |   | NIN ROAD, RIGHT TURN INTO MTWALUME STATION 79 RIGHT TURN  |
| 12.5 | 22064C22066V10049101 - MTWALUME TO UMZINTO  |   |   |
|      | INTO IFAFA BEACH, NO R84 (DROP AND PICK UP) AND RETUR<br>ALONG R104 WEST, RIGHT INTO UMZINTO AND PROCEED TO<br>OR   | N TO N2 FREEWAY, AI<br>UMZINTO TAXI RANK.                         | T INTO MTWALUME STATION, NO 79, LEFT INTO N2 FREEWAY, LEFT<br>ONG N2, LEFT INTO PARK RYNIE AND PROCEED TO UMZINTO |
|      | FROM MTWALUME TAXI RANK LEFT INTO AND ALONG UMZINT<br>UMZINTO MAIN ROAD AND PROCEED RIGHT INTO UMZINTO T.<br>OR<br>BICHT INTO BACK PYNIE OLD MAIN BOAD AND PROCEED TO         | AXI RANK.   |   |
|      | RIGHT INTO PARK RYNIE OLD MAIN ROAD AND PROCEED TO<br>PROCEED ALONG THE SAME ROUTE TO UMZINTO.<br>RETURN JOURNEY:   | SCOT BURGH HOSPI  | TAL, RIGHT TURN INTO SCOTTBURGH TAXI RANK, DROP OFF, AND  |
|      | ALONG MAIN ROAD, R104 FROM UMZINTO, LEFT INTO PARK R<br>INTO N2 FREEWAY, LEFT INTO UMZUMBE RIGHT TURN ALONG<br>ROAD ALONG ISIPOFU ROAD, RIGHT INTO MTWALUME TAXI R            | G MTWALUME WEST S   | O N2 FREEWAY, LEFT INTO IFAFA BEACH, R84 DROP AND RETURN<br>IDE OF MTWALUME R79 LEFT INTO PORT SHESPTONE OLD MAIN |
|      | OR<br>FROM UMZINTO TAXI RANK ALONG MAIN ROAD RIGHT TURN I   | INTO HIBBERDENE OL  | D MAIN RIGHT INTO MTWALUME TAXI RANK.   |
|      |   |   |   |

|  |                      | <b>transport</b> Department: Transport Province of KwaZulu-Nata   | GAZETTE<br>LGKZNG48-2023-MAR<br>REGION: ALL  |
|--|----------------------|---|--|
| 12.6   | 2206LS22066V10       | 0047685 - MTWALUME TO UMZINTO   |  |
|  | IFAFA BEACH N        |   | O RIGHT TURN INTO MTWALUME STATION NO.79,LEFT TURN INTO N2 FREEWAY LEFT TURN INTO<br>PREEWAY ALONG LEFT TURN INTO PARK RYNIE UMZINTO 104 ALONG WEST OF PARK RYNIE TO<br>TURN INTO UMZINTO TAXI RANK.                                     |
|  | -OR-                 |   |  |
| FROM MTWALUME TAXI RANK LEFT TURN INTO UMZINTO OLD MAIN ROAD ALONG LEFT TURN INTO ESPERANZ<br>RIGHT INTO UMZINTO MAIN ROAD ALONG RIGHT TURN INTO UMZINTO TAXI RANK OR RIGHT TURN INTO PARK<br>SCOTTBURGH HOSPITAL RIGHT TURN INTO SCOTTBURGH HOSPITAL RIGHT TURN INTO SCOTTBURGH TAXI R<br>PENNINGTON DROP OFF RENISHAW STATION BACK TO UMZINTO TAXI RANK. |                      | RN INTO UMZINTO TAXI RANK OR RIGHT TURN INTO PARK RYNIE OLD MAIN ROAD ALONG<br>URGH HOSPITAL RIGHT TURN INTO SCOTTBURGH TAXI RANK DROP OFF OR ALONG |  |
|  | BACK INTO N2 F       | DAD UMZINTO LEFT TURN INTO PARK   | RYNIE ROAD RIGHT TURN INTO N2 FREEWAY ALONG LEFT TURN INTO IFAFA BEACH 84 DROP<br>RIGHT TURN ALONG MTWALUME 79 LEFT TURN INTO PORT SHEPSTONE OLD MAIN ROAD   |
|  | -OR-                 |   |  |
|  | RETURN FROM<br>RANK. | UMZINTO TAXI RANK ALONG MAIN R  | DAD RIGHT TURN INTO HIBBERDENE OLD MAIN ROAD ALONG RIGHT TURNS MTWALUME TAXI   |
| 12.7   | 2206LS22067A10       | 0047684 - MTWALUME TO PORT SHEP   | STONE  |
|  | DROP AND PICK        | UP THEN TURN LEFT INTO PORT SH<br>LEFT TURN INTO REYNOLD STREET   | ROAD PORT SHEPSTONE AND HIBBERDENE TURN LEFT INTO HIBBERDENE SPAR TAXI RANK<br>EPSTONE OLD MAIN ROAD ALONG RIGHT TURN INTO BAISLY STREET RIGHT TURN INTO CONNOR<br>ALONG LEFT TURN INTO NELSON MANDELA AVENUE ALONG RIGHT TURN INTO PORT |
|  | -OR-                 |   |  |
|  |                      |   | N CHURCH ROAD ALONG LEFT TURN INTO NELSON MANDELA AVENUE ALONG RIGHT TURN INTO<br>H ROAD INTO FACTORIES DROP AND PICK BACK INTO PORT SHEPSTONETAXI RANK.   |

|      |  | <b>transport</b> Department: Transport Province of KwaZulu-Natal |             | GAZETTE<br>LGKZNG48-2023-MAR<br>REGION: ALL   |  |
|------|--|--|-------------|---|--|
| 1)   | Application Nun  | nber: APP0151079   | 2)          | Gazette Number: LGKZNG48-2023-MAR   |  |
| 3)   | Applicant: TM N<br>ID NO. 58062257<br>Association: MA  |  | 4)          | Applicant Address:<br>P.O. 47630<br>SEA PARK<br>4241  |  |
| 5)   | Existing Licence<br>ID NO. NOT APF   | 9 Holder: NOT APPLICABLE<br>LICABLE                              | 6)          | Existing Licence Holder Address:<br>NOT APPLICABLE  |  |
| 7)   | Type of applicat   | ion: NEW OPERATING LICENCE                                       | 8)          | Operating Licence Number: NOTAVAILABLE  |  |
| 9)   | Vehicle Type: M  | INIBUS   | 10)         | 1 X 15 (SEATED) + 0 (STANDING)  |  |
| 11)  | Region: UGU-O  | GWINI  |             |   |  |
| 12.1 | 22067A22067A00052281 - MADLALA TO PORT SHEPSTONE<br>FROM MADLALA TAXI RANK, INTO D686, PASS KWAMHLAHLANE, MADLALA TRIBAL COURT, DENVE ZOAR, IDOMBA, DEH'S TUCK SHOP, EMOYENI<br>STORE, KWAHULLEY AND JOKO, INTO P344 INTO N2 AND PASS MELVILLE, SUNWICH PORT, ANERLEY, SEA PARK UMTENTWENI GOLF COURSE, INTO<br>RYDER STREET AND PROCEED INTO PORT SHEPSTONE. OFFLOAD AND RETURN ALONG FORWARD ROUTE IN RESERVE. |  |             |   |  |
| 12.2 | FROM KWAMAD<br>INTO P198 OFFI  |  | PROCEED ALO | SCHOOL,KWAMABHEJE,NTIWA,GWABABENI,ESIKHALENI INTO D365<br>NG P464 INTO MANDELA DRIVE DIRECT TO PORT SHEPSTONE<br>C. |  |

|      |  | <b>transport</b><br>Department:<br>Transport<br><b>Province of KwaZulu-Natal</b> |             | GAZETTE<br>LGKZNG48-2023-MAR<br>REGION: ALL   |  |
|------|--|--|-------------|---|--|
| 1)   | Application Nur  | nber: APP0151081   | 2)          | Gazette Number: LGKZNG48-2023-MAR   |  |
| 3)   | Applicant: TM M<br>ID NO. 58062255<br>Association: MA  |  | 4)          | Applicant Address:<br>P.O. 47630<br>SEA PARK<br>4241  |  |
| 5)   | Existing Licence<br>ID NO. NOT APP   | e Holder: NOT APPLICABLE<br>PLICABLE   | 6)          | Existing Licence Holder Address:<br>NOT APPLICABLE  |  |
| 7)   | Type of applicat   | ion: NEW OPERATING LICENCE   | 8)          | Operating Licence Number: NOTAVAILABLE  |  |
| 9)   | Vehicle Type: M  | INIBUS   | 10)         | 1 X 15 (SEATED) + 0 (STANDING)  |  |
| 11)  | Region: UGU-O  | GWINI  |             |   |  |
| 12.1 | 22067A22067A20052281 - MADLALA TO PORT SHEPSTONE<br>FROM MADLALA TAXI RANK, INTO D686, PASS KWAMHLAHLANE, MADLALA TRIBAL COURT, DENVE ZOAR, IDOMBA, DEH'S TUCK SHOP, EMOYENI<br>STORE, KWAHULLEY AND JOKO, INTO P344 INTO N2 AND PASS MELVILLE, SUNWICH PORT, ANERLEY, SEA PARK UMTENTWENI GOLF COURSE, INTO<br>RYDER STREET AND PROCEED INTO PORT SHEPSTONE. OFFLOAD AND RETURN ALONG FORWARD ROUTE IN RESERVE. |  |             |   |  |
| 12.2 | FROM KWAMAD<br>INTO P198 OFF   |  | PROCEED ALO | SCHOOL,KWAMABHEJE,NTIWA,GWABABENI,ESIKHALENI INTO D365<br>NG P464 INTO MANDELA DRIVE DIRECT TO PORT SHEPSTONE<br> |  |

|      |  | <b>transport</b> Department: Transport Province of KwaZulu-Natal |               | GAZETTE<br>LGKZNG48-2023-MAR<br>REGION: ALL  |
|------|--|--|---------------|--|
| 1)   | Application Nur  | nber: APP0151083   | 2)            | Gazette Number: LGKZNG48-2023-MAR  |
| 3)   | Applicant: TM M<br>ID NO. 5806225<br>Association: MA   |  | 4)            | Applicant Address:<br>P.O 47630<br>SEA PARK<br>4241  |
| 5)   | Existing Licenc<br>ID NO. NOT APP  | e Holder: NOT APPLICABLE<br>PLICABLE                             | 6)            | Existing Licence Holder Address:<br>NOT APPLICABLE   |
| 7)   | Type of applicat   | tion: NEW OPERATING LICENCE                                      | 8)            | Operating Licence Number: NOTAVAILABLE   |
| 9)   | Vehicle Type: M  | IINIBUS  | 10)           | 1 X 15 (SEATED) + 0 (STANDING)   |
| 11)  | Region: UGU-O  | GWINI  |               |  |
| 12.1 | 22067A22067A00052281 - MADLALA TO PORT SHEPSTONE<br>FROM MADLALA TAXI RANK, INTO D686, PASS KWAMHLAHLANE, MADLALA TRIBAL COURT, DENVE ZOAR, IDOMBA, DEH'S TUCK SHOP, EMOYENI<br>STORE, KWAHULLEY AND JOKO, INTO P344 INTO N2 AND PASS MELVILLE, SUNWICH PORT, ANERLEY, SEA PARK UMTENTWENI GOLF COURSE, INTO<br>RYDER STREET AND PROCEED INTO PORT SHEPSTONE. OFFLOAD AND RETURN ALONG FORWARD ROUTE IN RESERVE. |  |               |  |
| 12.2 | FROM KWAMAD<br>INTO P198 OFF   |  | D PROCEED ALC | SCHOOL, KWAMABHEJE, NTIWA, GWABABENI, ESIKHALENI INTO D365<br>ING P464 INTO MANDELA DRIVE DIRECT TO PORT SHEPSTONE<br>(. |

| Ŷ              | Image: style="text-align: center;">transport         Department:         Transport         Province of KwaZulu-Natal   |  | GAZETTE<br>LGKZNG48-2023-MAR<br>REGION: ALL  |
|----------------|--|--|--|
| 1)             | Application Number: APP0151100   | 2)   | Gazette Number: LGKZNG48-2023-MAR  |
| 3)             | Applicant: SMC MTHETHWA<br>ID NO. 6910165358080<br>Association: NEWTOWN ABC TRANS MINIBUS OWNERS ASS.  | 4)   | Applicant Address:<br>A1022<br>INANDA NEWTOWN<br>INANDA<br>4310  |
| 5)             | Existing Licence Holder: NOT APPLICABLE<br>ID NO. NOT APPLICABLE   | 6)   | Existing Licence Holder Address:<br>NOT APPLICABLE   |
| 7)             | Type of application: NEW OPERATING LICENCE   | 8)   | Operating Licence Number: NOTAVAILABLE   |
| ,<br>9)<br>11) | Vehicle Type: MINIBUS<br>Region: GREATER NORTH   | 10)  | 1 X 15 (SEATED) + 0 (STANDING)   |
| 12.1           | 21004R2206OA00049229 - DURBAN METRO TO INANDA  |  |  |
|                | 5.1.SOLDIER'S WAY TAXI RANK  |  |  |
|                | SOLDIER'S WAY TAXI RANK, INTO FIELD STREET, INTO ALBERT STRI<br>ROAD; ONTO THE M25, INTO NTUZUMA ACCESS ROAD OFF-RAMP, LI<br>CIRCLE ROUTES IN REVERSE.   |  |  |
|                | 5.2. SOLDIER'S WAY TAXI RANK   |  |  |
|                | FROM SOLDIERS WAY TAXI RANK, INTO FIELD STREET, LEFT INTO LI<br>ONTO THE N2, ALONG THE KWAMASHU HIGHWAY (M25), INTO NTUZI<br>PROCEED ALONG ANY OF THE INNER CIRCLE ROUTES IN REVERSE.  | JMA ACCESS F   |  |
|                | 5.3. CENTENARY ROAD TAXI RANK  |  |  |
|                | FROM CENTENARY ROAD TAXI RANK, INTO MARKET ROAD, LEFT INT<br>COAST ROAD, INTO THE M25, INTO NTUZUMA ACCESS ROAD OFF-R/<br>INNER CIRCLE ROUTES IN REVERSE.  |  |  |
|                | 5.4. CENTENARY ROAD TAXI RANK  |  |  |
|                | FROM CENTENARY TAXI RANK, INTO MARKET ROAD, RIGHT INTO LE<br>INTO THE N2, ALONG THE N2, INTO KWAMASHU HIGHWAY (M25), INT<br>PROCEED ALONG ANY OF THE INNER ROUTES IN REVERSE.  | OPOLD STREE<br>O NTUZUMA A   | ET, INTO CANONGATE ROAD, INTO THE WESTERN FREEWAY (N3),<br>CCESS ROAD OFF-RAMP, LEFT INTO NTUZUMA ACCESS ROAD ANI  |
| 2.2            | 2202HT2206OB00049224 - INANDA NU TO INANDA-GLEBE   |  |  |
|                | APPROVED ROUTES 1, 2, 3, 4,5 NEWTOWN ABC TRANS MINIBUS OW,<br>C, SOWETO & INANDA GLEBE A.FROM A TAXI RANK CORNER OF KIN<br>BHEKUZULU ROAD, TURN RIGHT PROCEEDING ALONG KING BHEKU;<br>PARALLEL TO SOWETO, PROCEED UNTIL INTERSECTION WITH KING<br>ROAD AND THE ROAD TO INANDA NEWTOWN 'A". 'B.FROM THE RAN<br>KING BHEKUZULU ROAD, RIGHT INTO KING BHEKUZULU ROAD, LEFT<br>UNNAMED ROAD UNTIL INTERSECTION WITH SOWETO GROVE, LEFT<br>SANDLWANA DRIVE INTO SIYAYA ROAD, LEFT INTO KING BHEKUZUL<br>PROCEED TURNING LEFT INTO PHAPHAMA AVENUE, TURN RIGHT IN<br>ACCESS ROAD TO 'NEWTOWN 'A", TURN RIGHT INTO KING BHEKUZUL<br>LEFT INTO SANDLWANA DRIVE, ALONG SANDLWANA DRIVE, INTO SI<br>RIGHT INTO SOMLANALD RIVE, RIGHT INTO AN UNNAMED ROAD,<br>M25 'D. FROM A TAXI RANK CORNER OF KING BHEKUZULU ROAD,<br>INTO ACCESS ROAD, INTO SOWETO GROVE, RIGHT INTO SENZAKAH<br>SOWETO GROVE, THEN RIGHT INTO KING BHEKUZULU ROAD, LEFT | G BHEKUZULU<br>ZULU ROAD,<br>BHEKUZULU I<br>IK IN (1) ABOVI<br>I INTO ONNAM<br>I INTO SOWET<br>U ROAD, RIGH<br>ITO M25 "C.<br>JULU ROAD, RIG<br>YAYA ROAD, RIG<br>YAYA ROAD, RIG<br>YAYA ROAD, RIG<br>LEFT INTO ITH<br>AND ACCESS<br>ILE WALK, RIG | J ROAD AND AN ACCESS ROAD TO NEWTOWN 'A', LEFT INTO KING<br>URN LEFT BEFORE THE MARKET, PROCEED ALONG THIS ROAD<br>ROAD, PROCEED TO THE RANK CORNER OF KING BHEKUZULU<br>E, LEFT INTO KING BHEKUZULU ROAD, PROCEED TURN LEFT 'INT<br>ED ROAD TO INANDA GLEBE. TURN LEFT AND PROCEED ALONG A<br>O GROVE, TURN RIGHT INTO KING BHEKUZULU DRIVE, ALONG<br>IT INTO KHUPHUKA GROVE, LEFT INTO PHAPHAMA AVENUE,<br>FROM THE RANK CORNER OF KING BHEKUZULU ROAD AND THE<br>SHT INTO AN ACCESS ROAD, LEFT INTO KING BHEKUZULU ROAD,<br>IGHT INTO KING BHEKUZULU ROAD, LEFT INTO SINAMUVA DRIVE,<br>IENDELE DRIVE, LEFT INTO NTUZUMA ACCESS ROAD, RIGHT INTO<br>ROAD TO "NEWTOWN 'A', RIGHT INTO KING BHEKUZULU ROAD,<br>HT INTO MASICEBE WAY AND PROCEED TURNING LEFT INTO |
| 2.3            | 2206MU2206MV90131482 - NEWTOWN A TO NTUZUMA<br>FROM A TAXI RANK CORNER OF KING BHEKUZULU ROAD NEWTOWN<br>RAILWAY ROAD AND PROCEED TO BRIDGE CITY INTERMODAL FACIL  |  | ITHENDELE DRIVE LEFT INTO NTUZUMA ACCESS RIGHT TO  |
| 2.4            | 2206OA21004R00049226 - NEWTOWN TO DURBAN METRO   |  |  |
|                | 3. FROM ANY OF THE INNER CIRCLE ROUTE ABOVE TO DURBAN (AN<br>3.1. OLD NORTH COAST ROAD"  |  |  |
|                | NORTH COAST ROAD PASS CONNAUGHT BRIDGE INTO UMGENI ROA<br>FIELD STREET, LEOPOLD STREET, WARWICK AVENUE INTO CENTEN   |  |  |
|                | 3.2. VIA SPAGHETTI JUNCTION.   | DOAD   |  |
|                | N2 ON RAMP TO SPAGHETTI JUNCTION ALONG N3, INTO OLD DUTCH<br>RANK.<br>3.3. VIA POINT.  | I KOAD, LEFT I   | IN LU GEN LENARY RUAD AND PROCEED TO CENTENARY ROAD TA   |
|                | ALONG UNGEN ROAD, ARGYLE ROAD, BRICKHILL ROAD, POINT RO/<br>WAY, RIGHT INTO QUEENS STREET, RIGHT INTO FIELD STREET, RIG  |  |  |
|                | WAT, RIGHT INTO GOLENO OTREET, RIGHT INTO TIELD OTREET, RIG  |  |  |

|      |   | <b>transport</b> Department: Transport Province of KwaZulu-Natal          | GAZETTE<br>LGKZNG48-2023-MAR<br>REGION: ALL  |
|------|---|---|--|
| 12.5 | 2206OA21004R0                                 | 0049228 - INANDA NEWTOWN TO DURBA   | METRO  |
|      | M19, INTO SHEF                                | STONE ROAD, OLD MAIN ROAD, ESCOM  | ) AND ALONG THE M25, RIGHT INTO THE N2, INTO THE M19/ M21 OFF-RAMP, RIGHT INTO THE<br>ROAD, SHEPSTONE ROAD, RIGHT INTO CROMPTON STREET, RIGHT INTO OLD MAIN ROAD,<br>IEET TAXI RANK AND RETURN ALONG THE SAME ROUTE IN REVERSE.  |
|      | OR  |   |  |
|      | ROAD, ALEXANI                                 | DER ROAD TO WESTMED AND RETURN A  | D ROAD, HILLCLIMB ROAD, KHAYALAMI ROAD, CIRCUIT ROAD, MALCOLM ROAD, ALBERT<br>ONG ALEXANDER ROAD, LEFT INTO RICHMOND ROAD, INTO OLD MAIN ROAD, RIGHT INTO<br>ANK AND RETURN ALONG THE SAME ROUTE IN REVERSE.   |
| 12.6 | NU2202HT22060                                 | DB00049224 - INANDA TO INANDA   |  |
|      | NEWTOWN "A",<br>PROCEED ALON                  | ANK CORNER OF KING BHEKUZULU ROAD<br>LEFT INTO KING BHEKUZULU ROAD, TUR   | I RIGHT PROCEEDING ALONG KING BHEKUZULU ROAD, TURN LEFT BEFORE THE MARKET, OCEED UNTIL INTERSECTION WITH KING BHEKUZULU ROAD, PROCEED TO THE RANK  |
|      | BHEKUZULU RC<br>WITH SOWETO<br>LEFT INTO KING | OAD, LEFT INTO UNNAMED ROAD TO INAN<br>GROVE, LEFT INTO SOWETO GROVE, TUP | ILU ROAD, PROCEED TURN LEFT " INTO KING BHEKUZULU ROAD, RIGHT INTO KING<br>JA GLEBE. TURN LEFT AND PROCEED ALONG AN UNNAMED ROAD UNTIL INTERSECTION<br>N RIGHT INTO KING BHEKUZULU DRIVE, ALONG SANDLWANA DRIVE INTO SIYAYA ROAD,<br>KA GROVE, LEFT INTO PHAPHAMA AVENUE, PROCEED TURNING LEFT INTO PHAPHAMA |
|      | RIGHT INTO AN<br>RIGHT INTO KIN               | ACCESS ROAD, LEFT INTO KING BHEKUZ  | ND THE ACCESS ROAD TO "NEWTOWN "A", TURN RIGHT INTO KING BHEKUZULU ROAD,<br>JLU ROAD, LEFT INTO SANDLWANA DRIVE, ALONG SANDLWANA DRIVE, INTO SIYAYA ROAD,<br>/A DRIVE, RIGHT INTO SOMLANDELA DRIVE, RIGHT INTO AN UNNAMED ROAD, LEFT INTO<br>RIGHT INTO M25  |
|      | ROAD, INTO SO                                 | WETO GROVE, RIGHT INTO SENZAKAHLE   | AND ACCESS ROAD TO "NEWTOWN "A", RIGHT INTO KING BHEKUZULU ROAD, INTO ACCESS<br>WALK, RIGHT INTO MASICEBE WAY AND PROCEED TURNING LEFT INTO SOWETO GROVE,<br>INDLWANA DRIVE AND PROCEED AS PER ROUTE (B) ABOVE   |

| X    |  | transport  |                                 |  |
|------|--|--|---------------------------------|--|
| 2    |  | transport<br>Department:   |                                 | GAZETTE  |
| 2    |  | Transport  |                                 | LGKZNG48-2023-MAR  |
|      | Statione State                                       | Province of KwaZulu-Natal  |                                 | REGION: ALL  |
| 1)   | Application Nur                                      | nber: APP0151107   | 2)                              | Gazette Number: LGKZNG48-2023-MAR  |
| 3)   | Applicant: TH Z<br>ID NO. 7802195<br>Association: KV |  | 4)                              | Applicant Address:<br>J1369 MDONI ROAD<br>KWAMASHU   |
| 5)   | Existing Licenc<br>ID NO. 58051010                   | e Holder: NG BHENGU<br>000088  | 6)                              | 4359<br>Existing Licence Holder Address:<br>C 1713 UMZINTO ROAD<br>KWAMASHU<br>DURBAN<br>KWA-ZULU NATAL<br>4359  |
| 7)   | Type of applica                                      | tion: NORMAL TRANSFER  | 8)                              | Operating Licence Number: LGKZN1403002991  |
| 9)   | Vehicle Type: N                                      |  | 10)                             | 1 X 14 (SEATED) + 0 (STANDING)   |
| 11)  | Region: GREAT  |  |                                 | DUDDAN   |
| 12.1 |  | 00048164 - FROM KWAMASHU SECTIONS C,D,& B,K & J  | ANDL&MIO                        | DURBAN   |
|      | 2.1 C, D & B:  |  |                                 |  |
|      | ROAD, INTO INA                                       |  | EWAY (N3) ALC                   | AMANZIMTOTI ROAD, LEFT INTO MALANDELA ROAD, INTO INANDA<br>ING WESTERN FREEWAY (N3), LEFT TO BEREA ROAD NORTH, OLD<br>, LEFT INTO FIELD TO SOLDIER'S WAY TAXI RANK.  |
|      | ALTERNATIVEL   | Υ.   |                                 |  |
|      | FROM COMMER  | RCIAL ROAD, RIGHT GARDNER STREET, RIGHT INTO F   | PINE STREET IN                  | ITO WESTERN FREEWAY.   |
|      | ALTERNATIVEL   | Υ.   |                                 |  |
|      | MALANDELA RO   | DAD, M25, N2, INTO WESTERN FREEWAY (N3).   |                                 |  |
|      | 2.2 K & J  |  |                                 |  |
|      | MKHIWANE RO/<br>RIGHT INTO N2                        | AD, RIGHT INTO NYALA ROAD, INTO UNDLONDLO ROA  | AD, RIGHT INTO<br>TO WESTERN    | T INTO MPANGELE ROAD, LEFT INTO MCAKA ROAD, LEFT INTO<br>MALANDELA ROAD, INANDA ROAD, INTO INDANDA HIGHWAY,<br>FREEWAY (N3), LEFT TO BEREA ROAD NORTH,INTO OLD DUTCH<br>NTO FIELD, TO SOLDIER'S WAY TAXI RANK. |
|      | ALTERNATIVEL   | Y  |                                 |  |
|      | FROM COMMER  | RCIAL ROAD, RIGHT INTO GARDNER STREET, RIGHT II  | NTO PINE STRE                   | EET TO WESTERN FREEWAY.  |
|      | ALTERNATIVEL   | Υ.   |                                 |  |
|      | MALANDELA RO   | DAD, M25, N2, INTO WESTERN FREEWAY (N3).   |                                 |  |
|      | 2.3. L & M:  |  |                                 |  |
|      | MALANDELA RO<br>FREEWAY (N3),                        | DAD, INTO INANDA ROAD, INTO INANDA HIGHWAY, RIC  | GHT INTO N2 W                   | TO ZULU ROAD, LEFT INTO NTOMBELA ROAD, RIGHT INTO<br>ESTERN FREEWAY (N3) EAST BOUND, ALONG TO WESTERN<br>BHT INTO GREY STREET, LEFT INTO COMMERCIAL, LEFT INTO   |
|      | ALTERNATIVEL   | Υ.   |                                 |  |
|      | FROM COMMER  | RCIAL ROAD, RIGHT INTO GARDNER STREET, RIGHT II  | NTO PINE STRE                   | EET TO WESTERN FREEWAY.  |
|      | ALTERNATIVEL   | Υ.   |                                 |  |
|      | MALANDELA RO   | DAD, M25, N2, INTO WESTERN FREEWAY (N3).   |                                 |  |
|      | ALTERNATIVEL   | Υ.   |                                 |  |
|      | MAKHATHINI RO<br>WESTERN FREE                        | DAD, LEFT INTO MLANGENI ROAD, LEFT INTO NTOMB  | ELA ROAD INTO<br>WAY (N3), LEFT | D, RIGHT INTO SIBISI ROAD, INTO MKHWANAZI ROAD, LEFT INTO<br>D INANDA ROAD, INTOINANDA HIGHWAY, RIGHT INTO N2 INTO<br>TO BEREA ROAD NORTH, INTO OLD DUTCH ROAD, ALICE STREET,<br>D SOLDIER'S WAY TAXI RANK.    |
|      | ALTERNATIVEL   | Υ.   |                                 |  |
|      | FROM COMMER  | RCIAL ROAD, RIGHT INTO GARDNER STREET, RIGHT II  | NTO PINE STRE                   | EET TO WESTERN FREEWAY.  |
|      | ALTERNATIVEL   | Υ.   |                                 |  |
| L    | MALANDELA RO   | DAD, M25, N2 INTO WESTERN FREEWAY (N3).  |                                 |  |
| 12.2 | 2206UW21004R   | 00048158 - KWA-MASHU TOWNSHIP TO DURBAN  |                                 |  |
|      | ALONG THE WE   | SHU TAXI RANK, INTO MALANDELA ROAD, INTO INANI<br>STERN FREEWAY (N3), LEFT INTO BEREA ROAD NOR<br>CIAL, LEFT INTO FIELD STREET TO SOLDIER'S WAY TA | TH, INTO OLD I                  | INANDA HIGHWAY, RIGHT INTO N2, INTO WESTERN FREEWAY (N3)<br>DUTCH ROAD, ALICE STREET, RIGHT INTO GREY STREET, LEFT   |
|      | FROM COMMER  | CIAL ROAD, TURN RIGHT INTO GARDNER STREET, R   | IGHT INTO PINE                  | E STREET TO WESTERN FREEWAY.   |
|      |  | 'S WAY TAXI RANK, TO FIELD STREET, LEFT INTO LE<br>AD OFF-RAMP, INANDA HIGHWAY, MALANDELA ROAD   |                                 | T, TO CANNONGATE ROAD, INTO WESTERN FREEWAY (N3), INTO   |



transport Department: Transport Province of KwaZulu-Natal GAZETTE

LGKZNG48-2023-MAR

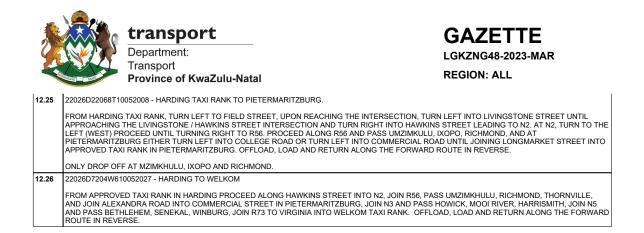
REGION: ALL

12.3 2206UW2206UW00048169 - KWA-MASHU TO STANGER

|      | FROM APPROVED TAXI RANK IN KWA-MASHU TO APPROVED TAXI RANK IN STANGER TO VERULAM<br>ALONG MALANDELA ROAD, RIGHT INTO M25, LEFT INTO THE N2, ALONG THE N2 LEFT INTO M41, ALONG THE M41 RIGHT INTO WICK STREET, LEFT<br>INTO IRELAND STREET, RIGHT INTO WICK STREET, RIGHT INTO R102, PROCEED ALONG R102, PROCEED ALONG R102 TO STANGER DIRECT AND<br>RETURN. |
|------|---|
| 12.4 | 2206UW2206M100048173 - KWA-MASHU TO POINT   |
|      | INWARDS: FROM KWA-MASHU TAXI RANK INTO MALANDELA ROAD, INTO M25 INTO NORTH COAST ROAD, INTO UMGENI ROAD, LEFT INTO ARGYLE<br>ROAD, RIGHT INTO BRICKHILL ROAD, INTO POINT ROAD, DIRECT AND RETURN.   |
|      | OUTWARDS: FROM POINT ROAD, RIGHT INTO BAY TERRACE ROAD, RIGHT INTO STANGER STREET, INTO ARGYLE ROAD, INTO UMGENI ROAD, INTO<br>M25, LEFT INTO MALANDELA ROAD, INTO KWA-MASHU TAXI RANK.   |
| 12.5 | 2206UW2206RK00048168 - KWA-MASHU TO PINETOWN  |
|      | 3 A. FROM APPROVED TAXI RANK IN KWA-MASHU TO APPROVED TAXI RANK IN PINETOWN VIA BESTER, CROSSROADS DIRECT AND RETURN ALONG<br>MALANDELA ROAD, LEFT INTO BHEJANE ROAD, ALONG BHEJANE ROAD, LEFT INTO SIBISI ROAD, RIGHT INTO NYALA ROAD, RIGHT INTO BHUNGEZI<br>ROAD, RIGHT INTO NTUZUMA ACCESS, RIGHT INTO M25 ON- RAMP AND PROCEED TO BESTER'S TAXI RANK.  |
|      | ALONG MALANDELA ROAD, LEFT INTO BHEJANE ROAD, RIGHT INTO ZULU ROAD, LEFT INTO NTOMBELA ROAD, LEFT INTO MALANDELA ROAD AND PROCEED TO CROSSROADS TAXI RANK.  |
|      | FROM THE RANK AT KWA-MASHU STATION ALONG ANY OF THE ROUTES ABOVE INTO AND ALONG MALANDELA ROAD, INTO INANDA ROAD, RIGHT<br>INTO THE N2, RIGHT INTO M19, ALONG THE M19, INTO ST.JOHN AVENUE, RIGHT INTO OLD MAIN ROAD (M31), LEFT INTO CROMPTON ROAD, RIGHT<br>INTO HILL STREET AND PROCEED TO THE TAXI RANK.  |

|           |   | transport  |  | GAZETTE  |
|-----------|---|--|--|--|
| 9         |   | Department:<br>Transport   |  | LGKZNG48-2023-MAR  |
| 4         | ALL SAUL  | Province of KwaZulu-Natal  |  | REGION: ALL  |
| 1)        | Application Nun   | nber: APP0151117   | 2)   | Gazette Number: LGKZNG48-2023-MAR  |
| 3)        | Applicant: NS D<br>ID NO. 70020808<br>Association: TH             |  | 4)   | Applicant Address:<br>P.O BOX 370<br>HARDING<br>4680   |
| 5)        | Existing Licence<br>ID NO. NOT APF                                | B Holder: NOT APPLICABLE<br>PLICABLE   | 6)   | Existing Licence Holder Address:<br>NOT APPLICABLE   |
| 7)<br>9)  | Type of applicat<br>Vehicle Type: M                               | ion: NEW OPERATING LICENCE   | 8)<br>10)  | Operating Licence Number: NOTAVAILABLE<br>1 X 15 (SEATED) + 0 (STANDING)   |
| 3)<br>11) | Region: UGU-O   |  | 10)  |  |
| ,<br>12.1 | 2100HE32019O1   | 0150038 - HARDING TO MATATIELE   |  |  |
|           | LIVINGSTONE S<br>AT N2 TURN TO                                    | TREET UNTIL YOU APPROACH LIVINGSTONE HAWKIN  | S STREET INT   | ET, UPON REACHING THE INTERSECTION TURN LEFT INTO<br>ERSECTION, TURN RIGHT INTO HAWKINS STREET LEADING TO N2,<br>FF – LOAD ) PROCEED UNTIL YOU REACH MATATIELE TAXI RANK   |
| 12.2      | 2100HE61002P1   | 0150056 - HARDING TO CARLETONVILLE (NW)  |  |  |
|           | LIVINGSTONE S<br>AT N2 JOIN R56,                                  | TREET UNTIL YOU APPROACH LIVINGSTONE /HAWKIN   | IS STREET IN1<br>I, WARDEN VIL                               | UPON REACHING THE INTERSECTION TURN LEFT INTO<br>TERSECTION, TURN RIGHT INTO HAWKINS STREET LEADING TO N2<br>LERS, VEREENINING (DROP & PASS), JOIN M2 TO CARTONVILLE<br>E THE SAME ROUTE.  |
| 12.3      | 2100HE6100G71   | 0150059 - HARDING TO ORKNEY  |  |  |
|           | LIVINGSTONE S<br>N2, AT N2 JOIN F                                 | TREET UNTIL YOU APPROACH LIVINGSTONE / HAWKIN<br>R56 PASS UMZIMKULU, IXOPO, RICHMOND, PIETERMA<br>JRN TOWARDS BETLEHEM, PASS BETLEHEM, LANDRY  | NS STREET IN<br>RITZBURG (DI                                 | UPON REACHING THE INTERSECTION TURN LEFT INTO<br>TERSECTION, TURN RIGHT INTO HAWKINS STREET LEADING TO<br>ROP AND PASS), JOIN THE N3 PASS HOWICK, MOOI RIVER,<br>JD AND STRAIGHT TO THE TAXI RANK IN ORKNEY AND USE THE  |
| 12.4      | 2100HE6100IN10  | 150055 - HARDING TO RUSTENBURG   |  |  |
|           | LIVINGSTONE S<br>N2 JOIN R56, PA<br>N1 NORTH GOIN                 | TREET UNTIL YOU APPROACH LIVINGSTONE / HAWKIN<br>SS UMZIMKULU, IXOPO, RICHMOND, PIETERMARITZBI   | NS STREET IN<br>URG (DROP A                                  | UPON REACHING THE INTERSECTION TURN LEFT INTO<br>TERSECTION, TURN RIGHT INTO HAWKINS STREET LEADING N2 AT<br>ND PASS), JOIN N3 TO JOHANNESBURG PROCEED UNTIL YOU JOIN<br>SEED UNTIL JOINING R511 PROCEED TO N4 TO RUSTENBURG TAXI  |
| 12.5      | 22026D11008Z10  | 0052026 - HARDING TO JOHANNESBURG  |  |  |
|           | AND JOIN ALEXA  | ANDRA ROAD INTO COMMERCIAL STREET IN PIETERM<br>ELBERG, BOKSBURG, SPRUIT, ALBERTON AND JOININ  | IARITZBURG,<br>G M2 TO RISS                                  | TO N2, JOIN R56, PASS UMZIMKHULU, RICHMOND, THORNVILLE,<br>JOIN N3 AND PASS HOWICK, MOOI RIVER, HARRISMITH, WARDEN,<br>IK STREET AND TURN RIGHT INTO DE VILLIERS IN JOHANNESBURG<br>JRG. OFFLOAD, LOAD AND RETURN ALONG THE FORWARD ROUTE  |
| 12.6      | 22026D21004R10  | 0052004 - HARDING TAXI RANK TO DURBAN.   |  |  |
|           | UNTIL APPROAC<br>AND TURN TO T<br>ROAD, TURN RIG<br>(OFFLOAD & LO | CHING LIVINGSTONE / HAWKINS STREET INTERSECTION<br>HE RIGHT (EAST) PROCEED AND TURN LEFT INTO JO<br>GHT TO OLD MAIN ROAD (TE HUIS), TURN RIGHT TO M<br>AD), (SWINTON ROAD), PROCEED TO N2 UNTIL YOU J<br>H STREET, WARWICK AVENUE, OLD DUTCH ROAD, CEI | DN, TURN RIGI<br>YNER ROAD, 1<br>IOBENI ROAD<br>OIN SMITH ST | G THE INTERSECTION, TURN LEFT INTO LIVINGSTONE STREET<br>HT INTO HAWKINS STREET LEADING TO N2. PROCEED ALONG N2<br>'URN LEFT INTO PROSPECTON ROAD, TURN RIGHT TO WILCOX<br>JOIN HIMALAYAS ROAD (PENDLEBURY ROAD), TO RANK 59A<br>REET, WARWICK AVENUE, OLD DUTCH ROAD, CENTENARY UNTIL<br>IIL YOU REACH RANK B. OFFLOAD, LOAD AND RETURN ALONG THE |
| 12.7      | 22026D22024E10  | 0052009 - HARDING TAXI RANK TO KOKSTAD.  |  |  |
|           | STREET UNTIL Y<br>PROCEED ALON                                    | OU APPROACH THE LIVINGSTONE / HAWKINS STREE  | T INTERSECT  | EACHING THE INTERSECTION, TURN LEFT INTO LIVINGSTONE<br>ION TURN RIGHT INTO HAWKINS STREET LEADING TO N2.<br>DVED TAXI RANK IN KOKSTAD TAXI RANK OFFLOAD, LOAD AND   |
| 12.8      |   | 0052007 - HARDING TAXI RANK TO IZINGOLWENI.  |  |  |
|           | STREET UNTIL Y<br>PROCEED ALON                                    | OU APPROACH THE LIVINGSTONE / HAWKINS STREE  | T INTERSECT  | REACHING THE INTERSECTION YOU TURN LEFT INTO LIVINGSTONE<br>ION; TURN RIGHT INTO HAWKINS STREET LEADING TO N2.<br>TO THE RIGHT INTO APPROVED TAXI RANK IN IZINGOLWENI.   |
| 12.9      | 22026D22026D0   | 0052010 - HARDING TAXI RANK TO EGUGWINI.   |  |  |
|           | STREET UNTIL A<br>PROCEED ALON                                    | APPROACHING THE LIVINGSTONE / HAWKINS STREET   | INTERSECTIC  | ACHING THE INTERSECTION, TURN LEFT INTO LIVINGSTONE<br>NI, TURN RIGHT INTO HAWKINS STREET LEADING TO N2.<br>E LEFT TO UMZIMKULU ROAD AND PROCEED INTO APPROVED<br>ITE IN REVERSE.  |
| 12.10     | 22026D22026D0   | 0052011 - HARDING TO KWA-JALI  |  |  |
|           | STREET UNTIL A<br>PROCEED ALON                                    | APPROACHING THE LIVINGSTONE / HAWKINS STREET   | INTERSECTIO  | ACHING THE INTERSECTION, TURN LEFT INTO LIVINGSTONE<br>IN; AND TURN RIGHT INTO HAWKINS STREET LEADING TO N2.<br>EFT (WEZA ROAD), PROCEED AGAIN INTO APPROVED TAXI RANK<br>N REVERSE.   |

|       |   | <b>transport</b><br>Department:<br>Transport                                   | GAZETTE<br>LGKZNG48-2023-MAR<br>REGION: ALL  |
|-------|---|--|--|
|       | State State                                     | Province of KwaZulu-Natal  | REGION: ALL  |
| 12.11 | FROM APPROVI<br>STREET UNTIL                    | APPROACHING THE LIVINGSTONE / HAWKIN   | IELD STREET UPON REACHING THE INTERSECTION, YOU TURN LEFT INTO LIVINGSTONE<br>S STREET INTERSECTION; TURN RIGHT INTO HAWKINS STREET LEADING TO N2. PROCEED<br>OVED TAXI RANK IN IKHWEZI (WEZA ROAD). OFFLOAD, LOAD AND RETURN ALONG THE  |
| 12.12 |   | 0052013 - HARDING TAXI RANK TO WEZA SA   | WMILL.   |
|       | STREET UNTIL                                    | YOU APPROACH THE LIVINGSTONE / HAWKI<br>NG N2 AND TURN LEFT (WEZA ROAD) INTO A | IELD STREET UPON REACHING THE INTERSECTION, TURN LEFT INTO LIVINGSTONE<br>NS STREET INTERSECTION; TURN RIGHT INTO HAWKINS STREET LEADING TO N2.<br>PPROVED TAXI RANK IN SAWMILL. OFFLOAD, LOAD AND RETURN ALONG THE FORWARD  |
| 12.13 | 22026D22026D0                                   | 0052014 - HARDING TAXI RANK TO KWA MBC   | DTHO.  |
|       | STREET UNTIL                                    | APPROACHING THE LIVINGSTONE / HAWKIN<br>TURN RIGHT (EAST), PROCEED INTO APPRO  | IELD STREET UPON REACHING THE INTERSECTION TURN LEFT INTO LIVINGSTONE<br>S STREET INTERSECTION, TURN RIGHT INTO HAWKINS STREET LEADING TO N2. PROCEED<br>DVED TAXI RANK IN KWAMBOTHO. OFFLOAD, LOAD AND RETURN ALONG THE FORWARD   |
| 12.14 | 22026D22026D0                                   | 0052015 - HARDING TO SANTOMBE  |  |
|       | STREET UNTIL                                    | APPROACHING LIVINGSTONE / HAWKINS ST<br>TURN RIGHT (EAST), PROCEED INTO APPRO  | IELD STREET UPON REACHING THE INTERSECTION, TURN LEFT INTO LIVINGSTONE<br>REET INTERSECTION, TURN RIGHT INTO HAWKINS STREET LEADING TO N2. PROCEED<br>OVED TAXI RANK IN SANTOMBE. OFFLOAD, LOAD AND RETURN ALONG THE FORWARD   |
| 12.15 | 22026D22026D0                                   | 0052016 - HARDING TAXI RANK TO NYUSWA  |  |
|       | STREET UNTIL                                    | YOU APPROACH THE LIVINGSTONE / HAWKI   | IELD STREET UPON REACHING THE INTERSECTION, YOU TURN LEFT INTO LIVINGSTONE<br>NS STREET INTERSECTION; TURN RIGHT INTO HAWKINS STREET LEADING TO N2.<br>NTO APPROVED TAXI RANK IN NYUSWA. OFFLOAD, LOAD AND RETURN ALONG THE  |
| 12.16 | 22026D22026D0                                   | 0052017 - HARDING TO RIETVLEI  |  |
|       | STREET UNTIL ALONG N2 AND                       | APPROACHING THE LIVINGSTONE/HAWKINS  | IELD STREET UPON REACHING THE INTERSECTION, TURN LEFT INTO LIVINGSTONE<br>STREET INTERSECTION; TURN RIGHT INTO HAWKINS STREET LEADING TO N2. PROCEED<br>DIN R56 (MANUBER) AND TURN RIGHT AND PROCEED INTO APPROVED TAXI RANK IN<br>VARD ROUTE IN REVERSE.  |
| 12.17 | 22026D22026D0                                   | 0052018 - HARDING TO NGUNJINI  |  |
|       | STREET UNTIL                                    | YOU APPROACH THE LIVINGSTONE / HAWKI   | IELD STREET UPON REACHING THE INTERSECTION, YOU TURN LEFT INTO LIVINGSTONE<br>NS STREET INTERSECTION; TURN RIGHT INTO HAWKINS STREET LEADING TO N2.<br>. YOU TURN TO THE RIGHT AT SINGISI ROAD AND PROCEED INTO APPROVED TAXI RANK<br>DRWARD ROUTE IN REVERSE.                                       |
| 12.18 | 22026D22026D0                                   | 0052019 - HARDING TO KWA-GQIGQA  |  |
|       | UNTIL APPROAD                                   | CHING THE LIVINGSTONE / HAWKINS STREE  | IELD STREET UPON REACHING THE INTERSECTION, LEFT INTO LIVINGSTONE STREET<br>T INTERSECTION, TURN RIGHT INTO HAWKINS STREET LEADING TO N2. AT HAWKINS<br>JNTIL YOU TURN TO THE LEFT TO KWA-GQIGQA ROAD P327 AND PROCEED INTO<br>NG THE FORWARD ROUTE IN REVERSE.                                      |
| 12.19 | 22026D22026D0                                   | 0052020 - HARDING TO KWAMACHI  |  |
|       | LEFT INTO LIVIN<br>ROAD UNTIL YO                | <b>IGSTONE STREET UNTIL YOU APPROACH TI</b>                                    | STREET UPON REACHING THE LIVINGSTONE / FIELD STREET INTERSECTION, YOU TURN<br>HE LIVINGSTONE / HAWKINS STREET YOU TURN TO THE LEFT AND PROCEED WITH BIZANA<br>P58 AND PROCEED INTO APPROVED TAXI RANK. OFFLOAD, LOAD AND RETURN ALONG  |
| 12.20 | 22026D22026D0                                   | 0052021 - HARDING TO UMZIMKHULU.   |  |
|       |   | ED TAXI RANK IN HARDING PROCEED ALON<br>O AND RETURN ALONG THE FORWARD ROU     | G HAWKINS STREET INTO N2, JOIN R56 TO APPROVED TAXI RANK UMZIMKHULU.<br>TE IN REVERSE.   |
| 12.21 | -   | 0052022 - HARDING TO BIZANA.   |  |
|       |   | PROVED TAXI RANK IN BIZANA IN THE EAST   | AWKINS STREET INTO N2, PROCEED UNTIL YOU JOIN GUNDRIFT/BIZANA, AND TURN LEFT<br>"ERN CAPE. OFFLOAD, LOAD AND RETURN ALONG THE FORWARD ROUTE FORWARD  |
| 12.22 | THEN TURN LEF                                   |  | ARDING PROCEED ALONG HAWKINS STREET INTO N2, PROCEED TOWARDS KOKSTAD<br>INTO R61 (PHAKADE) PROCEED INTO APPROVED TAXI RANK IN FLAGSTAFF.<br>TE IN REVERSE.   |
|       | ALTERNATIVEL'<br>HARDING.                       | Y: TURN AT MAGUSHENI (R61) TOWARDS BIZ   | ZANA, TURN LEFT AND JOIN HARDING ROAD AT THE NOMLACU TURN OFF PROCEED TO   |
| 12.23 | 22026D22026D0<br>AND TURN LEFT<br>FLAGSTAFF (DF | TOWARDS UMTATA AND TURN LEFT INTO<br>ROP OFF), PROCEED ALONG R61 TO LUSIKIS    | ARDING PROCEED ALONG HAWKINS STREET INTO N2, PROCEED AND PASS KOKSTAD<br>R61 (PHAKADE) PROCEDD AND TURN RIGHT AT MAGUSHENI AND PROCEED TO<br>IKI TAXI RANK. OFFLOAD, LOAD AND RETURN ALONG THE FORWARD ROUTE IN REVERSE.<br>ANA, TURN LEFT AND JOIN HARDING ROAD AT THE NOMLACU TURN OFF AND PROCEED |
| 12.24 | 22026D22067A1                                   | 0052006 - HARDING TO PORT SHEPSTONE  |  |
|       | UNTIL APPROAG<br>ALONG N2, TUR                  | CHING THE LIVINGSTONE / HAWKINS STREE  | STREET UPON REACHING THE INTERSECTION, TURN LEFT INTO LIVINGSTONE STREET<br>T INTERSECTION, AND TURN RIGHT INTO HAWKINS STREET LEADING TO N2. PROCEED<br>APPROVED TAXI RANK IN PORT SHEPSTONE. OFFLOAD, LOAD AND RETURN ALONG THE  |



|      |  |  |   | 0 A 7FTTF  |  |
|------|--|--|---|--|--|
| 2    |  | transport<br>Department:   |   | GAZETTE  |  |
| 2    |  | Transport  |   | LGKZNG48-2023-MAR  |  |
|      |  | Province of KwaZulu-Natal  |   | REGION: ALL  |  |
| 1)   | Application Nun  | nber: APP0151120   | 2)  | Gazette Number: LGKZNG48-2023-MAR  |  |
| 3)   | Applicant: DD N<br>ID NO. 60102202   |  | 4)  | Applicant Address:<br>P O BOX 475  |  |
|      |  | MBANANI TAXI ASSOCIATION(KZN)  |   | MARGATE  |  |
|      |  |  |   | 4275   |  |
| 5)   | Existing Licence   | e Holder: NOT APPLICABLE<br>PLICABLE   | 6)  | Existing Licence Holder Address:<br>NOT APPLICABLE   |  |
|      |  |  |   |  |  |
| 7)   | Type of applicat   | tion: NEW OPERATING LICENCE  | 8)  | Operating Licence Number: NOTAVAILABLE   |  |
| 9)   | Vehicle Type: M  |  | 10)   | 1 X 15 (SEATED) + 0 (STANDING)   |  |
| 11)  | Region: UGU-O  |  |   |  |  |
| 12.1 |  | 0055171 - PORT EDWARD TO PORT SHEPSTONE  |   |  |  |
|      | DRIVE - GOLDEN<br>SEA PROCEED N<br>WITH MARINE D<br>MCDONALDS FA<br>INTERSECTION,<br>SHEPSTONE, TU   | N MOON, DROP OFF IN MARINE DRIVE - UVONGO E<br>WARINE DRIVE R61 TOWARDS SHELLY BEACH, STO<br>RIVE, STOP AND PICK UP IN MARINE DRIVE (OLD D<br>RRM, STOP AND DROP OFF AT PORT SHEPSTONE<br>TURN LEFT IN BAZELY ROAD, TURN LEFT IN CONI<br>JRN LEFT IN RYDER STREET ACROSS NELSON MA   | BUS STOP UVONG<br>OP AT ABRIE SPIE<br>DRIVE-IN), PROCE<br>TECHNIKON PROC<br>NER STREET, TUR                         | IVE TOWARDS SHELLEY BEACH, MANABA PICK UP ON MARINE<br>O - MARINE DRIVE PICK UP AND DROP OFF AT ST. MICHAEL-ON-<br>S MARINE DRIVE AT PICK UP AND DROP OFF ZONE PROCEED<br>ED WITH MARINE DRIVE-PICK UP AND DROP OFF AT OLD<br>SEED WITH THE R61 - TURN RIGHT AT QUARRY ROAD<br>N RIGHT IN MCARTHUR STREET, TURN RIGHT IN DENNIS<br>O PORT SHEPSTONE TAXI RANK SAME ROUTE BACK.   |  |
| 12.2 | 2206FG22067A0  | 0194261 - PORT EDWARD TO PORT SHEPSTONE  |   |  |  |
|      | PICK UP AND DF<br>DROP OFF MAR<br>ALFORD ROAD J<br>STOP, PROCEEI<br>AT ST MICHAELS<br>DONALDS FARM<br>LEFT IN BAZLEY<br>RYDER STREET<br>POINT) AS PER  | ROP OFF AT MUNSTER, PROCEED TO TRAFALGAR<br>INA BEACH PROCEED TOWARDS SOUTHBROOM B<br>AND TURN RIGHT WITH ALFORD TO R620, PROCEE<br>D WITH MARINE DRIVE. UVONGO PICK UP AND DR<br>S, PROCEED TO SHELLY BEACH STOP AT ABRI SP<br>I STOP AND DROP OFF PORT SHEPSTONE TECHN<br>ROAD TURN LEFT INTO CORNNER ROAD TURN R<br>ACROSS NELSON MANDELA INTO PORT SHEPSTO<br>THE DECISION OF THE BOARD. | R PICK UP AND DRO<br>BUS STOP PICK UP<br>ED WITH R620 MAR<br>OP OFF UVONGO<br>VIES PICK UP AND I<br>IIKON PROCEED W | N LEFT TO R61 AND PROCEED WITH R61 TOWARDS MUNSTER<br>DP OFF AND PROCEED TOWARDS SAN LAMEER PICK UP AND<br>AND DROP. PROCEED STRAIGHT WITH R61, TURN LEFT TO<br>RINE DRIVE TO MANABA PICK UP AND DROP OFF AT MANABA BUS<br>BUS STOP, PROCEED TO ST MICHAELS PICK UP AND DROP OFF<br>OROP OFF, PROCEED WITH MARINE DRIVE TOWARDS MC<br>ITH R61TURN RIGHT AT QUARRY ROAD INTERSECTION TURN<br>JR STREET TURN RIGHT IN DENNIS SHEPSTONE TURN LEFT IN<br>IME ROUTE BACK TO PORT EDWARD.(CHANGE OF STARTING |  |
| 12.3 | 2206FG2206EZ0  | 0055162 - MARGATE TO PORT EDWARD   |   |  |  |
|      | ROAD, PROCEED<br>EDWARD, PICK U<br>THE R620 TOWA   | O WITH TOLL THROUGH SOUTHBHROOM, PICK UP AND DROPOFF AT SAN LAMEER, PROCEED ON   | AND DROP OFF SC<br>THE R620 TOWARD<br>STER,PROCEED ON   | OL,TURN RIGHT ALFORD AVENUE 61 - TURN LEFT R61 TOLL<br>JUTHBROOM,PROCEED ALONG R620 TOWARDS PORT<br>DS TRAFALGAR,PICK AND DROP OFF AT TRAFALGAR PROCEED ON<br>N THE R620 PICK UP AND DROP OFF AT IZINGOLWENI TURN  |  |
| 12.4 | 2206FG2206FK0  | 0055163 - 2. PORT EDWARD /IZINGOLWENI/BRAEM  | IER/MARGATE ROU   | JTE.   |  |
|      | IZINGOLWENI, T<br>ROAD- ENKOME<br>PROCEED TO B/  | 'URN RIGHT - GRAVEL ROAD BRAEMAR/ NZIMANDE<br>NI TOWARDS NZIMANDE, PROCEED ALONG PASS  | E ROAD, ENKONEN<br>ENTABENI SCHOO<br>ORT EDWARD PRO   | ROAD, PROCEED ALONG BRAEMAR ROAD TOWARDS<br>II STORE-DROP OFF AND PICK UP, PROCEED ALONG GRAVEL<br>DL, PROCEED SOMBISI STORE, TURN LEFT D861 TO WOZA<br>ICEED PAST TONGASI SCHOOL, TONGASI TAXI RANK,BALUNA  |  |
| 12.5 | FROM PORT ED<br>BEACH, TURN LI<br>TURN RIGHT IN  | EFT TOWARDS IZINGOLWENI, NZIMAKWE ROAD - 1   | TAR ROAD PROCE<br>ORE, PICK UP AND  | D R61 TOLL TOWARDS MARGATE, PROCEED R61 PAST PALM<br>ED TO THE OLD MUNSTER ROAD – MUNSTER SHOPPING CENTRE,<br>DROP OFF AT GATE STORE, TONGASI ROAD D1097,TURN RIGHT<br>RT EDWARD TAXI RANK.  |  |
| 12.6 | 2206FG220BGG0  | 00194259 - PORT EDWARD TO WOZA / NZIMAKWE F  | ROUTE.  |  |  |
|      | TURN LEFT TOV  | VARDS IZINGOLWENI. NZIMAKWE ROAD TARR RO   | OAD, PROCEED TO<br>P AND DROP OFF A   | R61 TOLL TOWARDS MARGATE, PROCEED R61 PALM BEACH,<br>D MUNSTER ROAD ?MUNSTER SHOPPING CENTRE, TURN RIGHT<br>AT GATE STORE, THONGASI ROAD D1097, TURN RIGHT D0861-<br>VARD TAXI RANK.   |  |
| 12.7 | 2206FG220BGG0  | 00194260 - PORT EDWARD - XOLO/ GCILIMA ROUTE   | E   |  |  |
|      | FROM PORT EDWARD / XOLO/ GCILIMA ROUTEPORT EDWARD TAXI RANK TOWARDS XOLO ROUTE TRIBAL AREA, PORT EDWARD/ IZINGOLWENI TARR<br>ROAD, TURN RIGHT PENDUKA TOWARDS GCILIMA AND MARGATE TAXI RANK, PROCEED WITH GRAVEL ROAD PENDUKA MANZAMHLOPHE GRAVEL<br>ROAD, PROCEED PASS JABULANI STORE D1095 GRAVEL XOLO SERVICE GRAVEL ROAD, PROCEED ALONG TOWARDS GCILIMA, KWA MKHIZE STORE ?<br>DROP OFF AND PICK UP, TURN LEFT TO D1092 NKOTHANENI, TURN AROUND AT NKOTHANEN/THUTHUKA TAXI RANK, TURN RIGHT OKHUSHWINI<br>GRAVEL ROAD, THOKOTHE ROAD SERVICE DELIHLAZO TAXI RANK, TURN AROUND SAME BACK. |  |   |  |  |
| 12.8 | 220BGG2206EZ0  | 00194262 - PORT EDWARD TO MARGATE.   |   |  |  |
|      | PICK UP AND DF<br>DROP OFF MAR<br>ALFORD ROAD  | ROP OFF AT MUNSTER, PROCEED TO TRAFALGAR<br>INA BEACH PROCEED TOWARDS SOUTHBROOM E<br>AND TURN RIGHT WITH ALFORD TO R620, PROCEE   | R PICK UP AND DRO<br>BUS STOP PICK UP<br>ED WITH R620 TO E  | RN LEFT TO R61 AND PROCEED WITH R61 TOWARDS MUNSTER<br>OP OFF AND PROCEED TOWARDS SAN LAMEER PICK UP AND<br>2 AND DROP OFF, PROCEED STRAIGHT WITH R61, TURN LEFT TO<br>EMOYENI TAXI RANK, SAME ROUTE BACK TO THE RANK.   |  |
| 12.9 | 220BGG2206FG0  | 00194258 - PORT EDWARD / BRAEMAR/IZINGOLWE   | NI/ MARGATE ROL   | JTE  |  |
|      | STARTING POINT – BREAMER ROAD, IZINGOLWENI, PORT EDWARD TURN LEFT INTO BREAMER ROAD. PROCEED ALONG BREAMER ROAD TOWARDS<br>IZINGOLWENI, TURN RIGHT- GRAVEL ROAD BREAMER /NZIMAKWE ROAD, ENKONENI STORE- DROP OFF AND PICK UP, PROCEED ALONG GRAVEL<br>ROAD – ENKONENI, TOWARDS NZIMAKWE, PROCEED ALONG, PASS ENTABENI SCHOOL, PROCEED SOMPISI STORE, TURN LEFT D861 TO WOZA,<br>PROCEED TO BHAMBULA TAXI RANK, THONGASI ROAD TOWARDS PORT EDWARD, PROCEED PASS THONGASI SCHOOL, THONGASI TAXI RANK,<br>BALULA ROAD, TURN RIGHT TOWARDS PORT EDWARD TAXI RANK, SAME ROUTINE BACK.             |  |   |  |  |



GAZETTE

LGKZNG48-2023-MAR

**REGION: ALL** 

KZPRERC2807320 - PORT EDWARD TO WOZA (ALTERNATIVE ROUTE) FROM WOZA NKONENI SPORTS FIELD PROCEED TO WOZA PICK AND DROP OFF KWANDELU, PROCEED TO MSINSINI PICK AND DROP OFF, PROCEED ALONG D0861 TURN LEFT P69 DROP OFF KWAMHAMBULA, TURN RIGHT D1097, PROCEED ALONG PICK AND DROP AT THONGATHI BUS STOP, TURN RIGHT INTO R61, PROCEED TO LEISURE BAY PICK AND DROP, THEN PROCEED TO PORT EDWARD AT THE ROBOT TURN RIGHT TO IZINGOLWENI AND TURN LEFT TO PORT EDWARD TAXI RANK AND RETURN BACK USING THE SAME ROUTE.

|          |   | transport  |   |                            | GAZETTE   |
|----------|---|--|---|----------------------------|---|
| 2        |   | Department:  | -   |                            |   |
| 4        |   | Transport<br>Province of KwaZulu-Nat   | al  |                            | REGION: ALL   |
| 1)       | Application Nur   | nber: APP0151131   | 2)  | Gaz                        | ette Number: LGKZNG48-2023-MAR  |
| 3)       | Applicant: SN M<br>ID NO. 68070954                            | IBUTHO   | 4)  | App<br>PO<br>UM            | licant Address:<br>BOX 169<br>KOMAAS  |
|          | Existing Licenc<br>ID NO. NOT APF                             | e Holder: NOT APPLICABLE<br>PLICABLE   | 6)  |                            | u<br>sting Licence Holder Address:<br>TAPPLICABLE   |
| 7)       | Type of applicat  | tion: NEW OPERATING LICENCE  | 8)  | Ope                        | erating Licence Number: NOTAVAILABLE  |
| 9)       | Vehicle Type: M   |  | 10)   | 1 X                        | 15 (SEATED) + 0 (STANDING)  |
| <u> </u> | Region: UGU-O   |  |   |                            |   |
| 12.1     |   | 0055280 - MKHUNYA TO DURBAN  |   |                            |   |
|          |   |  |   |                            | RANK ETC., DRIVE ALONG MARKED AND UNMARKED ROADS<br>ALONG AS STATED IN ROUTE 2 ABOVE TO THE DESTINATION   |
|          |   |  |   | /ERSE F                    | ROUTE2 ABOVE THEN PROCEED BACK TO THE DIFFERENT   |
| 12.2     | 22067422066O0   | 0055312 - MKHUNYA TO UMZINTO   |   |                            |   |
|          |   | P188 THEN PROCEED ALONG P197/  |   |                            | DNG P197/ 3 TURN BACK AT AMANDAWE JUCTION CORNER<br>POINT.  |
|          |   | RANK IN UMZINTO DRIVE BACKWAR  | RDS THEN PROCEED ALONG T  | O ALL T                    | HE PICK-UP POINTS.  |
| 12.3     | 2206742206SW1   | 0055290 - VULINDLELA RURAL AREA  | TO UMKOMAAS   |                            |   |
|          | D736, ETC THEN<br>EMSAHWENI TA<br>/3 THEN LEFT II             | N PROCEED ALONG CROWDER MAIN<br>XI RANK THEN DRIVE BACKWARDS A   | ROAD AND / OR D1112 TOWA<br>ALONG THE SAME ROADS. FR<br>ED STRAIGHT THEN RIGHT IN                       | RDS DU<br>OM CRO<br>FO ROB | WARKED AND UNMARKED ROADS SUCH AS D963, D152,<br>DUDU PICK-UP PASSENGERS AT TSHENKOMBE AREA AND<br>WORER MAIN ROAD TURR RIGHT INTO ROAD NUMBER P197<br>INSON STREET AND LEFT INTO BISSET STREET THEN PARK     |
|          | EITHER TURN R   | AS TAXI RANK JOIN PATTERSON ST   | EN PROCEED ALONG ROAD N   |                            | ND THEN PROCEED ALONG JOINING ROAD NUMBER P78<br>P78 AND TURN RIGHT INTO P197/ 3 THEN JOIN CROWDER  |
| 12.4     | 2206SL2206LS1   | 0055295 - AMANDAWE TO DURBAN   |   |                            |   |
|          | STATED ABOVE  | IN ROUTE 1.  | LONG R102 / P188 TURN LEFT  | INTO N                     | 2 FREEWAY TOWARDS NORTH AND DRIVE ALONG AS  |
|          | FREEWAY NOR   | WE JUNCTION TAXI RANK PROCEED<br>TH AND THEN PROCEED AS STATED<br>Y:   | IN ROUTE 1.   |                            | I RIGHT INTO ROAD NUMBER P78 THEN LEFT INTO N2  |
|          |   | WE JUNCTION TAXI RANK PROCEED<br>IT AND JOIN N2 FREEWAY NORTH.   | ALONG ROAD NUMBER P197/   | 3 DRIVE                    | E STRAIGHT AND AFTER PASSING SAPPI THEN MAGABHENI   |
| 12.5     | 2206SL2206LS1   | 0055308 - AMANDAWE TO DURBAN   |   |                            |   |
|          | PROCEED ALON  | NG R102 PASSING IIFRACOMBE THEN  | LONG P188 BECOMING R102 S<br>N DRIVE TO THE DESTINATION   | COTTS<br>POINTS            | BURGH DIRECTION TURN LEFT INTO R102 UMKOMAAS<br>S USING THE SAME FORWARD ROUTE IN 1 ABOVE.  |
|          | ALTERNATIVEL  |  |   |                            |   |
|          | STATED ABOVE<br>STREET, TURN<br>ALONG AND FO<br>REVERSE ROUT  | IN ROUTE 1 CARRY ON WITH P78 BE<br>LEFT INTO MOODIE STREET THE RIG<br>LLOW THE SAME FORWARD ROUTE<br>TE FROM RANK NUMBER 68A IN DUR                                    | ECOMING MACLEAN STREET T<br>GHT INTO R102 FROM SCOTTB<br>IN 1 ABOVE.<br>BAN FOLLOW THE REVERSE F        | HEN TU<br>URGH.<br>ROUTE # | THEN LEFT INTO N2 FREEWAY NORTH AND DRIVE ALONG AS<br>RN RIGHT INTO PATTERSON STREET BECOMING HARVEY<br>AFTER PASSING IIFRACOMBE THEN UMGABABA CONTINUED<br>IS STATED IN 1 ABOVE THEN ALONG N2 FREEWAY EITHER |
|          |   | AMP AT UMKOMAAS AND JOIN P78 T<br>I LEFT INTO R102 SCOTTBURGH THE  |   |                            | SAME FORWARD ROUTE IN REVERSE TO THE STARTING<br>TO THE STARTING POINT.   |
| 12.6     | 2206SL2206SH0   | 0055297 - AMANDAWE TO SCOTTBUR   | RGH   |                            |   |
|          |   | WE JUCTION TAXI RANK PROCEED A<br>THE TAXI RANK IN SCOTTBURGH.   | LONG R102/ P188 TURN RIGH   | r into f                   | R102 SCOTTBURGH DIRECTION THEN LEFT AIRTH STREET  |
|          | STREET TRAFFI<br>FORWARS ROU<br>PARK RYNE, PR<br>PASSENGERS L | OF SETTING DOWN PASSENGERS W<br>C CIRCLE THEN DRIVE BACK INTO A<br>TE IN REVERSE, AS STATED ABOVE<br>OCEED LEFT ALONG R102 AND DRIV<br>JSING THE ROAD R102 TO THE STAR | IRTH STREET AND DRIVE STR<br>IN 12. THE DIRECTION WILL LE<br>/E STRAIGHT INTO PARK RYNE<br>/TING POINT. | AIGHT 1<br>EAD BAC         | RYNE, PROCEED ALONG AIRTH STREET TOWARDS SCOTT<br>'HEN TURN LEFT INTO R102 AND FOLLOW THE SAME<br>IX TO THE STARTING POINT IN AMANDAWE JUNCTION. TO<br>ANK ON THE LEFT HAND SIDE. AFTER SETTING DOWN          |
| 12.7     |   | 0055299 - AMAHLONGWA TO SCOTTI   |   |                            |   |
|          | LEFT INTO ROA<br>DESTINATION P<br>REVERSE ROUT                | D NUMBER P188 BECOMING R102 SC<br>OINTS<br>rE:   | COTTBURGH DIRECTION THEN  | FOLLO                      | HICH LEAD TO THE MAIN ROAD NUMBER P197/ 3, TURN<br>W THR ROUTE AS STATED IN ROUTE 12 ABOVE TO BOTH  |
|          |   | EVERSE ROUTE IN 12 ABOVE, THEN<br>WERE USE IN 12 ABOVE.  | ALONG ROAD NUMBER P197/   | 3 DRIVE                    | BACK TO ALL PICK-UP POINTS USING THE SAME FORWARD   |

|      |                                 | transport   | GAZETTE  |
|------|---------------------------------|---|--|
| - Ch |                                 | Department:   | LGKZNG48-2023-MAR  |
|      |                                 | Transport   |  |
|      | Statisting State                | Province of KwaZulu-Natal   | REGION: ALL  |
| 12.8 |                                 | 0055270 - UMKOMAAS TO DURBAN  |  |
|      | CONTINUE AND                    |   | ON STREET BECOMING HARVEY ROAD TURN LEFT INTO MOODIE STREET THEN<br>AND PROCEED STRAIGHT ALONG R102 NORTH PASSING IIFRACOMBE, AND EITHER<br>DS NORTH.  |
|      | ALTERNATIVEL                    | Υ.  |  |
|      | RIGHT INTO N2<br>PASSENGERS A   | ON RAMP PROCEED ALONG N2 FREEWAY THE<br>T A DESIGNATED AREA DRIVE BACK TO N2 FR<br>T AGAIN INTO ADAMS ROAD IN AMANZIMTOT  | UTE CONTINUE ALONG R102. TURN LEFT INTO R603 (KINGSWAY/WINKLESPRUIT) AND<br>N LEFT INTO SEADOONE ROAD DOONSIDE OFF RAMP AFTER SETTING DOWN<br>EEWAY NORTHWADS. TURN LEFT INTO ADAMS ROAD OFF RAMP AND LEFT INTO LEWIS<br>TURN RIGHT INTO KINGSWAY R102 AND LEFT INTO ADAMS ROAD AND THEN DRIVE |
|      | ALTERNATIVEL                    | <i>′</i> ,  |  |
|      | HEATHER ROAD                    | AND LEFT AGAIN INTO DICKENS ROAD THEN<br>RRIVAL AT PROSPECTON TURN LEFT INTO JO<br>/35 AND THEN TURN RIGHT INTO PROSPECTO | SWAY AND THEN PROCEED ALONG R102 PASSING KINGSWAY HISPITAL. LEFT INTO<br>RIGHT INTO N2 FREEWAY NORTHWARDS AND CONTINUED DRIVING ALONG THE<br>YNER ROAD BECOMING JEFFELS ROAD AND PROCEED ALONG THEN TURN RIGHT INTO<br>N ROAD THEN LEFT INTO N2 FREEWAY NORTHWARDS AND PROCEED ALONG           |
|      | ALTERNATIVEL                    | Υ.  |  |
|      |                                 | ) PROSPECTON ROAD AND RIGHT INTO OLD N<br>TH COAST ROAD TOWARDS MEREBANK THEN   | AIN ROAD AND RIGHT INTO PRINCE MCWAYIZENI DRIVE. TURN RIGHT INTO M30 THEN DURBAN.  |
|      | ALTERNATEVEL                    | Y,  |  |
|      | JOIN M4 INKOSI                  | ALBERT LUTHULI AND CONTINUE DRIVING AL  | ANA ROAD THEN THEN LEFT INTO R102 TOWARDS DURBAN. PROCEED ALONG AND<br>DNG M4, OR TURN LEFT INTO AN OFF RAMP NEAR CLAIRWOOD HORSE RACE COURSE<br>NTO R102 SOUTH COAST ROAD THEN CARRY ON ALONG R102 SOUTH COAST ROAD.  |
|      | ALTERNATIVEL                    | <i>'</i> ,  |  |
|      | INTO BALFOR R<br>R102 EITHER.   | OAD BECOMING JACOBS ROAD THEN RIGHT II  | LEFT INTO M4 INKOSI ALBERT OR PRECEED ALONG QUALITY STREET THEN TURN LEFT<br>ITO M4 ON RAMP AND DRIVE ALONG TOWARDS DURBAN. ALONG SOUTH COAST ROAD   |
|      | ÀND FINALLY TU<br>(B) PROCEED A | IRN RIGHT INTO BEREA AND JOIN WEST STRE<br>ND JOIN WISLEY ROAD TOWARDS MAYDON W<br>7 RIGHT ON M5 TOWARDS UMBILO DIRECTION | NTO R102 UMBILO DIRECTION AND PROCEED ALONG R102N BECOMING UMBILO ROAD<br>ET<br>ARF THEN JOIN MYDON ROAD AND TURN LEFT INTO M11 / MOORE ROAD.<br>AGAIN INTO UMBILO ROAD BECOMING THEN DRIVE FORWARD AS STATED IN   |
| 12.9 | 2206SW2206LS0                   | 0055277 - DUDUDU TO DURBAN  |  |
|      | NUMBER P77 BE                   |   | MAIN SUCH AS D1112 AND OTHER UNMARKED ROADS, THEN DRIVE ALONG ROAD<br>I RIGHT INTO ROAD NUMBER P78 THEN LEFT INTO N2 FREEWAY TOWARDS NORTH AND   |
|      | ALTERNATIVEL<br>ALONG P197/3    |   | EEWAY NORTH AND PROCEED AS STATED IN ROUTE 1 ABOUVE.   |
|      | NUMBER P188 C                   | 68A IN DURBAN DRIVE BACKWARDS AS STATE  | D ABOVE ROUTE 1 THEN ALONG N2 FREEWAY EITHER TURN RIGHT INTO ROAD<br>IN ROAD NUMBER P78 TOWARDS THE LEFT THEN DRIVE BACK TO THE STARTING   |

|      |   | transport  |  |   | GAZETTE  |
|------|---|--|--|---|--|
| 2    |   | Department:  |  |   |  |
|      |   | Transport  |  |   | LGKZNG48-2023-MAR  |
|      | ALIBRITUDE SALIT  | Province of KwaZulu-Nata   | al   |   | REGION: ALL  |
| 1)   | Application Nur   | nber: APP0151133   | 2)   | Gazette Number  | r: LGKZNG48-2023-MAR   |
|      | Applicant: SN M<br>ID NO. 68070954<br>Association: VU                         |  | 4)<br>CIATION  | Applicant Addre<br>PO BOX 169<br>UMKOMAAS   | ess:   |
|      | Existing Licenc<br>ID NO. NOT APP   | e Holder: NOT APPLICABLE<br>PLICABLE   | 6)   | 4170<br>Existing Licence<br>NOT APPLICABI   | e Holder Address:<br>LE  |
| _    | Tune of empliced  |  |  | Oncreting Licen   |  |
| .,   | Vehicle Type: M   | tion: NEW OPERATING LICENCE  | 8)<br>10)  |   | ice Number: NOTAVAILABLE<br>) + 0 (STANDING)   |
| - /  | Region: UGU-O   |  | 10)  |   | ) * 0 (01/ 412/ 400)   |
| 12.1 | 22067421004R10  | 0055280 - MKHUNYA TO DURBAN  |  |   |  |
|      |   |  |  |   | RIVE ALONG MARKED AND UNMARKED ROADS<br>ATED IN ROUTE 2 ABOVE TO THE DESTINATION   |
|      | PICK-UP POINTS  | MBER 68A IN DURBAN DRIVE BACKWA<br>S MENTIONED TO THE DESTINATION F  |  | ERSE ROUTE2 ABOV  | 'E THEN PROCEED BACK TO THE DIFFERENT  |
| 12.2 |   | 0055312 - MKHUNYA TO UMZINTO   |  |   |  |
|      |   | P188 THEN PROCEED ALONG P197/ 3  |  |   | URN BACK AT AMANDAWE JUCTION CORNER  |
|      | FROM THE TAX  | RANK IN UMZINTO DRIVE BACKWARE   |  | DALL THE PICK-UP P  | OINTS.   |
| 12.3 |   | 0055290 - VULINDLELA RURAL AREA 1  |  |   |  |
|      | D736, ETC THEN<br>EMSAHWENI TA<br>/3 THEN LEFT II                             | N PROCEED ALONG CROWDER MAIN F<br>XI RANK THEN DRIVE BACKWARDS AI  | ROAD AND / OR D1112 TOWA<br>LONG THE SAME ROADS. FR<br>D STRAIGHT THEN RIGHT IN  | RDS DUDUDU PICK-UF<br>OM CROWDER MAIN I<br>O ROBINSON STREE                       | UNMARKED ROADS SUCH AS D963, D152,<br>P PASSENGERS AT TSHENKOMBE AREA AND<br>ROAD TURN RIGHT INTO ROAD NUMBER P197<br>T AND LEFT INTO BISSET STREET THEN PARK  |
|      | EITHER TURN R   | AS TAXI RANK JOIN PATTERSON STR  | N PROCEED ALONG ROAD NU  |   | DCEED ALONG JOINING ROAD NUMBER P78<br>N RIGHT INTO P197/ 3 THEN JOIN CROWDER  |
| 12.4 | 2206SL2206LS10  | 0055295 - AMANDAWE TO DURBAN   |  |   |  |
|      | STATED ABOVE  | IN ROUTE 1.  | ONG R102 / P188 TURN LEFT  | INTO N2 FREEWAY T   | OWARDS NORTH AND DRIVE ALONG AS  |
|      | FREEWAY NOR   | WE JUNCTION TAXI RANK PROCEED A<br>TH AND THEN PROCEED AS STATED II<br>Y:  | N ROUTE 1.   |   | ROAD NUMBER P78 THEN LEFT INTO N2  |
|      |   | WE JUNCTION TAXI RANK PROCEED A<br>IT AND JOIN N2 FREEWAY NORTH.   | ALONG ROAD NUMBER P197/  | 3 DRIVE STRAIGHT A  | ND AFTER PASSING SAPPI THEN MAGABHENI  |
| 12.5 | 2206SL2206LS1   | 0055308 - AMANDAWE TO DURBAN   |  |   |  |
|      | PROCEED ALON  | IG R102 PASSING IIFRACOMBE THEN  |  |   | CTION TURN LEFT INTO R102 UMKOMAAS<br>SAME FORWARD ROUTE IN 1 ABOVE.   |
|      | ALTERNATIVEL  |  |  |   |  |
|      | STATED ABOVE<br>STREET, TURN<br>ALONG AND FO<br>REVERSE ROUT<br>TAKE AN OFF R | IN ROUTE 1 CARRY ON WITH P78 BEC<br>LEFT INTO MOODIE STREET THE RIGH<br>LLOW THE SAME FORWARD ROUTE IN<br>TE FROM RANK NUMBER 68A IN DURB<br>AMP AT UMKOMAAS AND JOIN P78 TH | COMING MACLEAN STREET T<br>HT INTO R102 FROM SCOTTBI<br>N 1 ABOVE.<br>SAN FOLLOW THE REVERSE F<br>IEN DRIVE BACKWARDS USIN | HEN TURN RIGHT INT<br>JRGH. AFTER PASSII<br>OUTE AS STATED IN<br>G THE SAME FORWA | TO N2 FREEWAY NORTH AND DRIVE ALONG AS<br>O PATTERSON STREET BECOMING HARVEY<br>NG IIFRACOMBE THEN UMGABABA CONTINUED<br>1 ABOVE THEN ALONG N2 FREEWAY EITHER<br>RD ROUTE IN REVERSE TO THE STARTING |
| 12.6 | -   | LEFT INTO R102 SCOTTBURGH THEN<br>0055297 - AMANDAWE TO SCOTTBUR   |  | E BACK TO THE STAR  |  |
|      |   |  |  | INTO R102 SCOTTBL   | JRGH DIRECTION THEN LEFT AIRTH STREET  |
|      | THEN PARK IN T<br>REVERSE ROUT  | THE TAXI RANK IN SCOTTBURGH.   |  |   |  |
|      | STREET TRAFFI<br>FORWARS ROU<br>PARK RYNE, PR<br>PASSENGERS L                 | C CIRCLE THEN DRIVE BACK INTO AIF<br>TE IN REVERSE, AS STATED ABOVE IN<br>OCEED LEFT ALONG R102 AND DRIVE<br>JSING THE ROAD R102 TO THE START                                | RTH STREET AND DRIVE STR<br>N 12. THE DIRECTION WILL LE<br>E STRAIGHT INTO PARK RYNE<br>'ING POINT.                        | AIGHT THEN TURN LE<br>AD BACK TO THE ST   | EED ALONG AIRTH STREET TOWARDS SCOTT<br>FT INTO R102 AND FOLLOW THE SAME<br>ARTING POINT IN AMANDAWE JUNCTION. TO<br>LEFT HAND SIDE. AFTER SETTING DOWN  |
| 12.7 |   | 0055299 - AMAHLONGWA TO SCOTTB   |  |   |  |
|      | LEFT INTO ROA<br>DESTINATION P<br>REVERSE ROUT                                | D NUMBER P188 BECOMING R102 SCC<br>OINTS<br>'E:  | OTTBURGH DIRECTION THEN  | FOLLOW THR ROUTE  | D THE MAIN ROAD NUMBER P197/ 3, TURN<br>E AS STATED IN ROUTE 12 ABOVE TO BOTH  |
|      |   | WERE USE IN 12 ABOVE.  | LONG ROAD NUMBER P 19//  | DAUN DAUN TO ALL  | THE ONLY CONTROLOGING THE GAME FORWARD   |

|      |                                 | transport  | GAZETTE  |
|------|---------------------------------|--|--|
| 1    |                                 | Transport  | LGRZNG40-2023-MAR  |
|      | Statute State                   | Province of KwaZulu-Natal  | REGION: ALL  |
|      |                                 |  |  |
| 12.8 | 2206SW21004R0                   | 0055270 - UMKOMAAS TO DURBAN   |  |
|      | CONTINUE AND                    |  | ON STREET BECOMING HARVEY ROAD TURN LEFT INTO MOODIE STREET THEN<br>AND PROCEED STRAIGHT ALONG R102 NORTH PASSING IIFRACOMBE, AND EITHER<br>DS NORTH.  |
|      | ALTERNATIVEL                    | Υ.   |  |
|      | RIGHT INTO N2 (<br>PASSENGERS A | ON RAMP PROCEED ALONG N2 FREEWAY THE<br>T A DESIGNATED AREA DRIVE BACK TO N2 FR<br>FT AGAIN INTO ADAMS ROAD IN AMANZIMTOTI | UTE CONTINUE ALONG R102. TURN LEFT INTO R603 (KINGSWAY/WINKLESPRUIT) AND<br>N LEFT INTO SEADOONE ROAD DOONSIDE OFF RAMP AFTER SETTING DOWN<br>EEWAY NORTHWADS. TURN LEFT INTO ADAMS ROAD OFF RAMP AND LEFT INTO LEWIS<br>TURN RIGHT INTO KINGSWAY R102 AND LEFT INTO ADAMS ROAD AND THEN DRIVE |
|      | ALTERNATIVELY                   | <b>/</b> ,   |  |
|      | HEATHER ROAD<br>FREEWAY. ON A   | AND LEFT AGAIN INTO DICKENS ROAD THEN<br>RRIVAL AT PROSPECTON TURN LEFT INTO JO<br>/35 AND THEN TURN RIGHT INTO PROSPECTO  | SWAY AND THEN PROCEED ALONG R102 PASSING KINGSWAY HISPITAL. LEFT INTO<br>RIGHT INTO N2 FREEWAY NORTHWARDS AND CONTINUED DRIVING ALONG THE<br>YNER ROAD BECOMING JEFFELS ROAD AND PROCEED ALONG THEN TURN RIGHT INTO<br>N ROAD THEN LEFT INTO N2 FREEWAY NORTHWARDS AND PROCEED ALONG           |
|      | ALTERNATIVEL                    | Υ.   |  |
|      |                                 | ) PROSPECTON ROAD AND RIGHT INTO OLD M<br>TH COAST ROAD TOWARDS MEREBANK THEN I  | AIN ROAD AND RIGHT INTO PRINCE MCWAYIZENI DRIVE. TURN RIGHT INTO M30 THEN DURBAN.  |
|      | ALTERNATEVEL                    | .Y,  |  |
|      | JOIN M4 INKOSI                  | ALBERT LUTHULI AND CONTINUE DRIVING ALC  | ANA ROAD THEN THEN LEFT INTO R102 TOWARDS DURBAN. PROCEED ALONG AND<br>DNG M4, OR TURN LEFT INTO AN OFF RAMP NEAR CLAIRWOOD HORSE RACE COURSE<br>NTO R102 SOUTH COAST ROAD THEN CARRY ON ALONG R102 SOUTH COAST ROAD.  |
|      | ALTERNATIVELY                   | <i>′</i> ,   |  |
|      | INTO BALFOR R<br>R102 EITHER.   | OAD BECOMING JACOBS ROAD THEN RIGHT IN   | LEFT INTO M4 INKOSI ALBERT OR PRECEED ALONG QUALITY STREET THEN TURN LEFT<br>ITO M4 ON RAMP AND DRIVE ALONG TOWARDS DURBAN. ALONG SOUTH COAST ROAD   |
|      | AND FINALLY TU<br>(B) PROCEED A | IRN RIGHT INTO BEREA AND JOIN WEST STRE<br>ND JOIN WISLEY ROAD TOWARDS MAYDON W.<br>7 RIGHT ON M5 TOWARDS UMBILO DIRECTION |  |
| 12.9 | 2206SW2206LS0                   | 0055277 - DUDUDU TO DURBAN   |  |
|      | NUMBER P77 BE                   |  | VAIN SUCH AS D1112 AND OTHER UNMARKED ROADS, THEN DRIVE ALONG ROAD<br>I RIGHT INTO ROAD NUMBER P78 THEN LEFT INTO N2 FREEWAY TOWARDS NORTH AND   |
|      | ALTERNATIVEL<br>ALONG P197/3 1  |  | EEWAY NORTH AND PROCEED AS STATED IN ROUTE 1 ABOUVE.   |
|      | NUMBER P188 C                   | 68A IN DURBAN DRIVE BACKWARDS AS STATE   | D ABOVE ROUTE 1 THEN ALONG N2 FREEWAY EITHER TURN RIGHT INTO ROAD<br>N ROAD NUMBER P78 TOWARDS THE LEFT THEN DRIVE BACK TO THE STARTING  |

| 1           |   | transport  |                                    | GAZETTE   |           |
|-------------|---|--|------------------------------------|---|-----------|
| 2           |   | Department:  |                                    | LGKZNG48-2023-MAR   |           |
| 4           | Allowing Sun  | Transport<br><b>Province of KwaZulu-Natal</b>  |                                    | REGION: ALL   |           |
| 1)          | Application Nur   | nber: APP0151137   | 2)                                 | Gazette Number: LGKZNG48-2023-MAR   |           |
| 3)          | Applicant: MT N<br>ID NO. 74071953<br>Association: TH   |  | 4)                                 | Applicant Address:<br>P. O BOX 951<br>HARDING   |           |
| 5)          | Existing Licenc<br>ID NO. NOT APF   | e Holder: NOT APPLICABLE<br>PLICABLE   | 6)                                 | 4680<br>Existing Licence Holder Address:<br>NOT APPLICABLE  |           |
| 7)<br>9)    | Type of applicat<br>Vehicle Type: M<br>Region: UGU-O  |  | 8)<br>10)                          | <b>Operating Licence Number:</b> NOTAVAILABLE<br>1 X 15 (SEATED) + 0 (STANDING)   |           |
| 11)<br>12.1 |   | 0052010 - HARDING TAXI RANK TO EGUGWINI.   |                                    |   |           |
|             | FROM APPROVI<br>STREET UNTIL /<br>PROCEED ALON  | ED TAXI RANK IN HARDING TURN LEFT TO FIELD S<br>APPROACHING THE LIVINGSTONE / HAWKINS STRE | EET INTERSECTIO                    | ACHING THE INTERSECTION, TURN LEFT INTO LIVINGSTON<br>ON; TURN RIGHT INTO HAWKINS STREET LEADING TO N2.<br>HE LEFT TO UMZIMKULU ROAD AND PROCEED INTO APPRC<br>UTE IN REVERSE.  |           |
| 12.2        | 22026D22026D0   | 0052011 - HARDING TO KWA-JALI  |                                    |   |           |
|             | STREET UNTIL A  | APPROACHING THE LIVINGSTONE / HAWKINS STRE   | EET INTERSECTIO                    | ACHING THE INTERSECTION, TURN LEFT INTO LIVINGSTON<br>ON; AND TURN RIGHT INTO HAWKINS STREET LEADING TO<br>LEFT (WEZA ROAD), PROCEED AGAIN INTO APPROVED TAY<br>IN REVERSE.     | ) N2.     |
| 12.3        | 22026D22026D00052012 - HARDING TO EKHWEZI<br>FROM APPROVED TAXI RANK IN HARDING TURN LEFT TO FIELD STREET UPON REACHING THE INTERSECTION, YOU TURN LEFT INTO LIVINGSTONE<br>STREET UNTIL APPROACHING THE LIVINGSTONE / HAWKINS STREET INTERSECTION; TURN RIGHT INTO HAWKINS STREET LEADING TO N2. PROCEED<br>ALONG N2 AND TURN LEFT (WEST) PROCEEDS INTO APPROVED TAXI RANK IN IKHWEZI (WEZA ROAD). OFFLOAD, LOAD AND RETURN ALONG THE<br>FORWARD ROUTE IN REVERSE. |  |                                    |   |           |
| 12.4        | 22026D22026D0   | 0052013 - HARDING TAXI RANK TO WEZA SAWMILL  |                                    |   |           |
|             | STREET UNTIL '  | YOU APPROACH THE LIVINGSTONE / HAWKINS STF   | REET INTERSECTI                    | ACHING THE INTERSECTION, TURN LEFT INTO LIVINGSTON<br>TION; TURN RIGHT INTO HAWKINS STREET LEADING TO N2<br>N SAWMILL. OFFLOAD, LOAD AND RETURN ALONG THE FO                    | 2.        |
| 12.5        | 22026D22026D0   | 0052014 - HARDING TAXI RANK TO KWA MBOTHO.   |                                    |   |           |
|             | STREET UNTIL /  | APPROACHING THE LIVINGSTONE / HAWKINS STRE<br>TURN RIGHT (EAST), PROCEED INTO APPROVED T   | EET INTERSECTIO                    | ACHING THE INTERSECTION TURN LEFT INTO LIVINGSTON<br>ON, TURN RIGHT INTO HAWKINS STREET LEADING TO N2. I<br>AMBOTHO. OFFLOAD, LOAD AND RETURN ALONG THE FOF                     | PROCEED   |
| 12.6        | 22026D22026D0   | 0052015 - HARDING TO SANTOMBE  |                                    |   |           |
|             | STREET UNTIL /  | APPROACHING LIVINGSTONE / HAWKINS STREET II<br>TURN RIGHT (EAST), PROCEED INTO APPROVED T  | NTERSECTION, TU                    | ACHING THE INTERSECTION, TURN LEFT INTO LIVINGSTON<br>TURN RIGHT INTO HAWKINS STREET LEADING TO N2. PROC<br>NTOMBE. OFFLOAD, LOAD AND RETURN ALONG THE FORM                     | CEED      |
| 12.7        | 22026D22026D0   | 0052016 - HARDING TAXI RANK TO NYUSWA.   |                                    |   |           |
|             | STREET UNTIL  | YOU APPROACH THE LIVINGSTONE / HAWKINS STF   | REET INTERSECTI                    | ACHING THE INTERSECTION, YOU TURN LEFT INTO LIVING<br>TION; TURN RIGHT INTO HAWKINS STREET LEADING TO N2<br>ANK IN NYUSWA. OFFLOAD, LOAD AND RETURN ALONG TH                    | 2.        |
| 12.8        | 22026D22026D0   | 0052017 - HARDING TO RIETVLEI  |                                    |   |           |
|             | STREET UNTIL A  | APPROACHING THE LIVINGSTONE/HAWKINS STREE  | ET INTERSECTION<br>6 (MANUBER) AND | ACHING THE INTERSECTION, TURN LEFT INTO LIVINGSTON<br>N; TURN RIGHT INTO HAWKINS STREET LEADING TO N2. PI<br>D TURN RIGHT AND PROCEED INTO APPROVED TAXI RANK<br>SE.            | ROCEED    |
| 12.9        | 22026D22026D0   | 0052018 - HARDING TO NGUNJINI  |                                    |   |           |
|             | STREET UNTIL  | YOU APPROACH THE LIVINGSTONE / HAWKINS STF   | REET INTERSECTI<br>FURN TO THE RIG | ACHING THE INTERSECTION, YOU TURN LEFT INTO LIVING<br>TION; TURN RIGHT INTO HAWKINS STREET LEADING TO N2<br>GHT AT SINGISI ROAD AND PROCEED INTO APPROVED TAY<br>VERSE.         | 2.        |
| 12.10       | 22026D22026D0   | 0052019 - HARDING TO KWA-GQIGQA  |                                    |   |           |
|             | UNTIL APPROAD   | CHING THE LIVINGSTONE / HAWKINS STREET INTE  | RSECTION, TURN<br>YOU TURN TO THE  | ACHING THE INTERSECTION, LEFT INTO LIVINGSTONE STR<br>N RIGHT INTO HAWKINS STREET LEADING TO N2. AT HAWK<br>IE LEFT TO KWA-GQIGQA ROAD P327 AND PROCEED INTO<br>JTE IN REVERSE. | KINS      |
| 12.11       | 22026D22026D0   | 0052020 - HARDING TO KWAMACHI  |                                    |   |           |
|             | LEFT INTO LIVIN<br>ROAD UNTIL YO  | IGSTONE STREET UNTIL YOU APPROACH THE LIVI   | NGSTONE / HAW                      | NG THE LIVINGSTONE / FIELD STREET INTERSECTION, YOU<br>KINS STREET YOU TURN TO THE LEFT AND PROCEED WIT<br>YO APPROVED TAXI RANK. OFFLOAD, LOAD AND RETURN A                    | TH BIZANA |

|          |   | ransport   |                              | GAZETTE  |  |
|----------|---|--|------------------------------|--|--|
| 9        |   | Department:  |                              | LGKZNG48-2023-MAR  |  |
| 4        |   | ransport<br>rovince of KwaZulu-Natal   |                              | REGION: ALL  |  |
| 1)       | Application Numb  | ər: APP0151142   | 2)                           | Gazette Number: LGKZNG48-2023-MAR  |  |
| 3)       | Applicant: FW NG<br>ID NO. 7111230310<br>Association: THUT  |  | 4)                           | Applicant Address:<br>P.O BOX 375<br>HARDING<br>4680   |  |
| 5)       | Existing Licence H<br>ID NO. NOT APPLI  | Iolder: NOT APPLICABLE<br>CABLE  | 6)                           | Existing Licence Holder Address:<br>NOT APPLICABLE   |  |
| 7)<br>9) | Type of application<br>Vehicle Type: MIN  | n: NEW OPERATING LICENCE<br>BUS  | 8)<br>10)                    | Operating Licence Number: NOTAVAILABLE<br>1 X 15 (SEATED) + 0 (STANDING)   |  |
| 11)      | Region: UGU-OGV   |  | ,                            |  |  |
| 12.1     | 22026D22026D0005  | 2010 - HARDING TAXI RANK TO EGUGWINI.  |                              |  |  |
|          | STREET UNTIL APP<br>PROCEED ALONG   | PROACHING THE LIVINGSTONE / HAWKINS STREET   | INTERSECTIC<br>TURN TO TH    | CHING THE INTERSECTION, TURN LEFT INTO LIVINGSTONE<br>N; TURN RIGHT INTO HAWKINS STREET LEADING TO N2.<br>E LEFT TO UMZIMKULU ROAD AND PROCEED INTO APPROVED<br>TE IN REVERSE.     |  |
| 12.2     | FROM APPROVED<br>STREET UNTIL APP<br>PROCEED ALONG  | PROACHING THE LIVINGSTONE / HAWKINS STREET   | INTERSECTIC                  | CHING THE INTERSECTION, TURN LEFT INTO LIVINGSTONE<br>N; AND TURN RIGHT INTO HAWKINS STREET LEADING TO N2.<br>EFT (WEZA ROAD), PROCEED AGAIN INTO APPROVED TAXI RANK<br>N REVERSE. |  |
| 12.3     | FROM APPROVED<br>STREET UNTIL APP   | PROACHING THE LIVINGSTONE / HAWKINS STREET<br>RN LEFT (WEST) PROCEEDS INTO APPROVED TAX    | INTERSECTIC                  | CHING THE INTERSECTION, YOU TURN LEFT INTO LIVINGSTONE<br>N; TURN RIGHT INTO HAWKINS STREET LEADING TO N2. PROCEED<br>WEZI (WEZA ROAD). OFFLOAD, LOAD AND RETURN ALONG THE         |  |
| 12.4     | 22026D22026D0005  | 2013 - HARDING TAXI RANK TO WEZA SAWMILL.  |                              |  |  |
|          | FROM APPROVED TAXI RANK IN HARDING TURN LEFT TO FIELD STREET UPON REACHING THE INTERSECTION, TURN LEFT INTO LIVINGSTONE<br>STREET UNTIL YOU APPROACH THE LIVINGSTONE / HAWKINS STREET INTERSECTION; TURN RIGHT INTO HAWKINS STREET LEADING TO N2.<br>PROCEED ALONG N2 AND TURN LEFT (WEZA ROAD) INTO APPROVED TAXI RANK IN SAWMILL. OFFLOAD, LOAD AND RETURN ALONG THE FORWARD<br>ROUTE IN REVERSE. |  |                              |  |  |
| 12.5     | 22026D22026D0005  | 2014 - HARDING TAXI RANK TO KWA MBOTHO.  |                              |  |  |
|          | STREET UNTIL APP  | PROACHING THE LIVINGSTONE / HAWKINS STREET<br>RN RIGHT (EAST), PROCEED INTO APPROVED TAXI  | INTERSECTIC                  | CHING THE INTERSECTION TURN LEFT INTO LIVINGSTONE<br>IN, TURN RIGHT INTO HAWKINS STREET LEADING TO N2. PROCEED<br>MBOTHO. OFFLOAD, LOAD AND RETURN ALONG THE FORWARD               |  |
| 12.6     | 22026D22026D0005  | 2015 - HARDING TO SANTOMBE   |                              |  |  |
|          | STREET UNTIL APP  | PROACHING LIVINGSTONE / HAWKINS STREET INTE<br>RN RIGHT (EAST), PROCEED INTO APPROVED TAXI | RSECTION, TI                 | CHING THE INTERSECTION, TURN LEFT INTO LIVINGSTONE<br>JRN RIGHT INTO HAWKINS STREET LEADING TO N2. PROCEED<br>TOMBE: OFFLOAD, LOAD AND RETURN ALONG THE FORWARD                    |  |
| 12.7     | 22026D22026D0005  | 2016 - HARDING TAXI RANK TO NYUSWA.  |                              |  |  |
|          | STREET UNTIL YO   | J APPROACH THE LIVINGSTONE / HAWKINS STREE<br>N2 AND TURN RIGHT (EAST), PROCEED INTO APPRO | T INTERSECTI                 | CHING THE INTERSECTION, YOU TURN LEFT INTO LIVINGSTONE<br>ON; TURN RIGHT INTO HAWKINS STREET LEADING TO N2.<br>INK IN NYUSWA. OFFLOAD, LOAD AND RETURN ALONG THE                   |  |
| 12.8     | 22026D22026D0005  | 2017 - HARDING TO RIETVLEI   |                              |  |  |
|          | STREET UNTIL APP<br>ALONG N2 AND TU   | ROACHING THE LIVINGSTONE/HAWKINS STREET IN   | NTERSECTION<br>ANUBER) AND   | CHING THE INTERSECTION, TURN LEFT INTO LIVINGSTONE<br>I; TURN RIGHT INTO HAWKINS STREET LEADING TO N2. PROCEED<br>J TURN RIGHT AND PROCEED INTO APPROVED TAXI RANK IN<br>E.        |  |
| 12.9     | 22026D22026D0005  | 2018 - HARDING TO NGUNJINI   |                              |  |  |
|          | STREET UNTIL YOU<br>PROCEED ALONG   | J APPROACH THE LIVINGSTONE / HAWKINS STREE   | T INTERSECTI<br>N TO THE RIG | CHING THE INTERSECTION, YOU TURN LEFT INTO LIVINGSTONE<br>ON; TURN RIGHT INTO HAWKINS STREET LEADING TO N2.<br>HT AT SINGISI ROAD AND PROCEED INTO APPROVED TAXI RANK<br>ERSE.     |  |
| 12.10    | 22026D22026D0005  | 2019 - HARDING TO KWA-GQIGQA   |                              |  |  |
|          | UNTIL APPROACHI<br>STREET TURN LEF  | NG THE LIVINGSTONE / HAWKINS STREET INTERSE  | CTION, TURN<br>TURN TO TH    | CHING THE INTERSECTION, LEFT INTO LIVINGSTONE STREET<br>RIGHT INTO HAWKINS STREET LEADING TO N2. AT HAWKINS<br>E LEFT TO KWA-GQIGQA ROAD P327 AND PROCEED INTO<br>TE IN REVERSE.   |  |
| 12.11    | 22026D22026D0005  | 2020 - HARDING TO KWAMACHI   |                              |  |  |
|          | LEFT INTO LIVINGS   | TONE STREET UNTIL YOU APPROACH THE LIVINGS<br>URN TO THE LEFT TO KWAMACHI ROAD P58 AND F   | STONE / HAW                  | G THE LIVINGSTONE / FIELD STREET INTERSECTION, YOU TURN<br>KINS STREET YOU TURN TO THE LEFT AND PROCEED WITH BIZANA<br>D APPROVED TAXI RANK. OFFLOAD, LOAD AND RETURN ALONG        |  |

| No.  |  | <b>transport</b> Department: Transport Province of KwaZulu-Natal  |  | <b>GAZETTE</b><br>LGKZNG48-2023-MAR<br>REGION: ALL   |
|------|--|---|--|--|
| 1)   | Application Nur  | nber: APP0151145  | 2)   | Gazette Number: LGKZNG48-2023-MAR  |
| 3)   | Applicant: SC M<br>ID NO. 49121354<br>Association: ISI   |   | 4)   | Applicant Address:<br>N 585 UMLAZI<br>P O UMLAZI T/SHIP<br>DURBAN<br>KWA-ZULU NATAL<br>4000  |
| 5)   | Existing Licence<br>ID NO. NOT APP   | 9 Holder: NOT APPLICABLE<br>2LICABLE  | 6)   | Existing Licence Holder Address:<br>NOT APPLICABLE   |
| 7)   | Type of applicat   | ion: NEW OPERATING LICENCE  | 8)   | Operating Licence Number: LGKZN1103000116  |
| 9)   | Vehicle Type: M  |   | 10)  | 1 X 9-16 (SEATED) + 0 (STANDING)   |
| 11)  | Region: NINGIZ   | MU 1  |  |  |
| 12.1 | FROM ISIPINGO<br>LANE, LEFT INT<br>SYDNEY ROAD,<br>FIELD STREET,<br>PROCEED TO M<br>MARKET ROAD,<br>AVENUE, LEFT I<br>ALTERNATE: FF<br>TOYOTA MAIN O<br>DRIVE, TURN AF | D OLD MAIN ROAD, RIGHT INTO PROSPECTION ROAD (F<br>INTO WARWICK AVENUE, RIGHT WEST STREET TO THE<br>RIGHT INTO COMMERCIAL ROAD. LEFT INTO ALIWAL ST<br>ARKET ROAD: RANK 49- OFFLOAD.1.1. RETURN ROUTEL<br>PROCEED TO JOIN M4, LEFT N2, RIGHT INTO PROSPEC<br>NTO ISIPINGO TAXI RANK.12.<br>ROM ISIPINGO TAXI RANK.4LEXANDRA AVENUE PROCE<br>GATE, PROCEED ON PROSPECTON ROAD, LEFT INTO JO<br>SOUND AT SAPREF REFINERY GATES, AND PROCEED O | 2102). LEFT II<br>EATRE LANE<br>REET, LEFT<br>DURBAN TO<br>TON ROAD (<br>EED AS PER I<br>DYNER ROAD<br>DN REFINERY | R AVENUE TURN LEFT INTO THOMAS LANE. RIGHT INTO CHURCH<br>NTO N2, LEFT INTO M4, LEFT INTO MOORE ROAD, RIGHT INTO<br>TAXI RANK (2) OR PROCEED ALONG WEST STREET, LEFT INTO<br>INTO ORDINANCE ROAD, STRAIGHT INTO LEOPOLD STREET,<br>ISIPINGO FROM RANK 49 ON MARKET ROAD PROCEED ON<br>R102), LEFT INTO OLD MAIN ROAD, RIGHT INTO ALEXANDRA<br>ROUTE ONE TO TAXI RANK ON PROSPECTON ROAD OUTSIDE<br>D, LEFT INTO THE EAST AVENUE ROAD. RIGHT INTO REFINERY<br>' DRIVE. RIGHT INTO THE EAST AVENUE, RIGHT INTO<br>AND RETURN ALONG THE SAME ROUTE TO ISIPINGO TAXI |
|      | RANK1.3.<br>RETURN ROUT  |   | E LANE, LEFT   | INTO WEST STREET, LEFT INTO FIELD STREET, LEFT INTO  |

|       |   | transport<br>Department:<br>Transport<br>Province of KwaZulu-Natal   |   | <b>GAZETTE</b><br>LGKZNG48-2023-MAR<br>REGION: ALL  |
|-------|---|--|---|---|
| 1)    | Application Num   | nber: APP0151146   | 2)  | Gazette Number: LGKZNG48-2023-MAR   |
| 3)    | Applicant: NP M<br>ID NO. 79111307<br>Association: TH               |  | 4)  | Applicant Address:<br>P.O BOX 323<br>HARDING<br>4680  |
| 5)    | Existing Licence<br>ID NO. NOT APP                                  | 9 Holder: NOT APPLICABLE<br>PLICABLE   | 6)  | Existing Licence Holder Address:<br>NOT APPLICABLE  |
| 7)    | Type of applicat  | ion: NEW OPERATING LICENCE   | 8)  | Operating Licence Number: NOTAVAILABLE  |
| 9)    | Vehicle Type: M   | INIBUS   | 10)   | 1 X 15 (SEATED) + 0 (STANDING)  |
| 11)   | Region: UGU-OG  | GWINI  |   |   |
| 12.1  | 2100HE32019O1   | 0150038 - HARDING TO MATATIELE   |   |   |
|       | LIVINGSTONE S<br>AT N2 TURN TO                                      | TREET UNTIL YOU APPROACH LIVINGSTONE HAWKIN  | S STREET INT  | ET, UPON REACHING THE INTERSECTION TURN LEFT INTO<br>ERSECTION, TURN RIGHT INTO HAWKINS STREET LEADING TO N2,<br>FF – LOAD ) PROCEED UNTIL YOU REACH MATATIELE TAXI RANK  |
| 12.2  | 2100HE61002P10  | 0150056 - HARDING TO CARLETONVILLE (NW)  |   |   |
|       | LIVINGSTONE S<br>AT N2 JOIN R56,                                    | TREET UNTIL YOU APPROACH LIVINGSTONE /HAWKIN   | IS STREET INT<br>I, WARDEN VIL                                | UPON REACHING THE INTERSECTION TURN LEFT INTO<br>ERSECTION, TURN RIGHT INTO HAWKINS STREET LEADING TO N2<br>LERS, VEREENINING (DROP & PASS), JOIN M2 TO CARTONVILLE<br>E THE SAME ROUTE.  |
| 12.3  | 2100HE6100G71   | 0150059 - HARDING TO ORKNEY  |   |   |
|       | LIVINGSTONE S<br>N2, AT N2 JOIN F                                   | TREET UNTIL YOU APPROACH LIVINGSTONE / HAWKII<br>R56 PASS UMZIMKULU, IXOPO, RICHMOND, PIETERMA<br>JRN TOWARDS BETLEHEM, PASS BETLEHEM, LANDR`  | NS STREET IN<br>RITZBURG (DI                                  | UPON REACHING THE INTERSECTION TURN LEFT INTO<br>TERSECTION, TURN RIGHT INTO HAWKINS STREET LEADING TO<br>ROP AND PASS), JOIN THE N3 PASS HOWICK, MOOI RIVER,<br>D AND STRAIGHT TO THE TAXI RANK IN ORKNEY AND USE THE  |
| 12.4  | 2100HE6100IN10  | 150055 - HARDING TO RUSTENBURG   |   |   |
|       | LIVINGSTONE S<br>N2 JOIN R56, PA<br>N1 NORTH GOIN                   | TREET UNTIL YOU APPROACH LIVINGSTONE / HAWKII<br>SS UMZIMKULU, IXOPO, RICHMOND, PIETERMARITZB  | NS STREET IN<br>URG (DROP AI                                  | UPON REACHING THE INTERSECTION TURN LEFT INTO<br>TERSECTION, TURN RIGHT INTO HAWKINS STREET LEADING N2 AT<br>ND PASS), JOIN N3 TO JOHANNESBURG PROCEED UNTIL YOU JOIN<br>SEED UNTIL JOINING R511 PROCEED TO N4 TO RUSTENBURG TAXI   |
| 12.5  | 22026D11008Z10  | 052026 - HARDING TO JOHANNESBURG   |   |   |
|       | AND JOIN ALEXA<br>VILLIERS, HEIDE                                   | ANDRA ROAD INTO COMMERCIAL STREET IN PIETERN<br>ELBERG, BOKSBURG, SPRUIT, ALBERTON AND JOININ  | ARITZBURG, G<br>M2 TO RISS                                    | TO N2, JOIN R56, PASS UMZIMKHULU, RICHMOND, THORNVILLE,<br>JOIN N3 AND PASS HOWICK, MOOI RIVER, HARRISMITH, WARDEN,<br>IK STREET AND TURN RIGHT INTO DE VILLIERS IN JOHANNESBURG<br>JRG. OFFLOAD, LOAD AND RETURN ALONG THE FORWARD ROUTE   |
| 12.6  | 22026D21004R10  | 0052004 - HARDING TAXI RANK TO DURBAN.   |   |   |
|       | UNTIL APPROAC<br>AND TURN TO TI<br>ROAD, TURN RIC<br>(OFFLOAD & LO/ | HING LIVINGSTONE / HAWKINS STREET INTERSECTION<br>HE RIGHT (EAST) PROCEED AND TURN LEFT INTO JO<br>GHT TO OLD MAIN ROAD (TE HUIS), TURN RIGHT TO M<br>40), (SWINTON ROAD), PROCEED TO N2 UNTIL YOU J<br>I STREET, WARWICK AVENUE, OLD DUTCH ROAD, CE | on, turn rigi<br>Yner road, t<br>Iobeni road<br>Ioin smith st | G THE INTERSECTION, TURN LEFT INTO LIVINGSTONE STREET<br>HT INTO HAWKINS STREET LEADING TO N2. PROCEED ALONG N2<br>'URN LEFT INTO PROSPECTON ROAD, TURN RIGHT TO WILCOX<br>JOIN HIMALAYAS ROAD (PENDLEBURY ROAD), TO RANK 59A<br>REET, WARWICK AVENUE, OLD DUTCH ROAD, CENTENARY UNTIL<br>IL YOU REACH RANK B. OFFLOAD, LOAD AND RETURN ALONG THE |
| 12.7  | 22026D22024E10  | 0052009 - HARDING TAXI RANK TO KOKSTAD.  |   |   |
|       | STREET UNTIL Y<br>PROCEED ALON                                      | OU APPROACH THE LIVINGSTONE / HAWKINS STREE  | T INTERSECTI  | EACHING THE INTERSECTION, TURN LEFT INTO LIVINGSTONE<br>ON TURN RIGHT INTO HAWKINS STREET LEADING TO N2.<br>OVED TAXI RANK IN KOKSTAD TAXI RANK OFFLOAD, LOAD AND   |
| 12.8  | 22026D22026D00  | 0052007 - HARDING TAXI RANK TO IZINGOLWENI.  |   |   |
|       | STREET UNTIL Y<br>PROCEED ALON                                      | OU APPROACH THE LIVINGSTONE / HAWKINS STREE  | T INTERSECTI  | EACHING THE INTERSECTION YOU TURN LEFT INTO LIVINGSTONE<br>ON; TURN RIGHT INTO HAWKINS STREET LEADING TO N2.<br>TO THE RIGHT INTO APPROVED TAXI RANK IN IZINGOLWENI.  |
| 12.9  | 22026D22026D00  | 0052010 - HARDING TAXI RANK TO EGUGWINI.   |   |   |
|       | STREET UNTIL A<br>PROCEED ALON                                      | <b>APPROACHING THE LIVINGSTONE / HAWKINS STREET</b>  | INTERSECTIC   | CHING THE INTERSECTION, TURN LEFT INTO LIVINGSTONE<br>N; TURN RIGHT INTO HAWKINS STREET LEADING TO N2.<br>E LEFT TO UMZIMKULU ROAD AND PROCEED INTO APPROVED<br>TE IN REVERSE.  |
| 12.10 | 22026D22026D00  | 0052011 - HARDING TO KWA-JALI  |   |   |
|       | STREET UNTIL A<br>PROCEED ALON                                      | <b>APPROACHING THE LIVINGSTONE / HAWKINS STREET</b>  | INTERSECTIC   | CHING THE INTERSECTION, TURN LEFT INTO LIVINGSTONE<br>N; AND TURN RIGHT INTO HAWKINS STREET LEADING TO N2.<br>EFT (WEZA ROAD), PROCEED AGAIN INTO APPROVED TAXI RANK<br>N REVERSE.  |

|       |  | <b>transport</b> Department: Transport Province of KwaZulu-Natal            | GAZETTE<br>LGKZNG48-2023-MAR<br>REGION: ALL  |  |
|-------|--|---|--|--|
| 12.11 | FROM APPROVI<br>STREET UNTIL   | APPROACHING THE LIVINGSTONE / HAWK  | FIELD STREET UPON REACHING THE INTERSECTION, YOU TURN LEFT INTO LIVINGSTONE<br>INS STREET INTERSECTION; TURN RIGHT INTO HAWKINS STREET LEADING TO N2. PROCEED<br>PROVED TAXI RANK IN IKHWEZI (WEZA ROAD). OFFLOAD, LOAD AND RETURN ALONG THE                         |  |
| 12.12 | 22026D22026D0  | 0052013 - HARDING TAXI RANK TO WEZA S                                       | SAWMILL.   |  |
|       | STREET UNTIL   | YOU APPROACH THE LIVINGSTONE / HAWI<br>NG N2 AND TURN LEFT (WEZA ROAD) INTO | FIELD STREET UPON REACHING THE INTERSECTION, TURN LEFT INTO LIVINGSTONE<br>KINS STREET INTERSECTION; TURN RIGHT INTO HAWKINS STREET LEADING TO N2.<br>APPROVED TAXI RANK IN SAWMILL. OFFLOAD, LOAD AND RETURN ALONG THE FORWARD                                      |  |
| 12.13 | 22026D22026D0  | 0052014 - HARDING TAXI RANK TO KWA MI                                       | вотно.   |  |
|       | STREET UNTIL   | APPROACHING THE LIVINGSTONE / HAWKI<br>TURN RIGHT (EAST), PROCEED INTO APP  | FIELD STREET UPON REACHING THE INTERSECTION TURN LEFT INTO LIVINGSTONE<br>INS STREET INTERSECTION, TURN RIGHT INTO HAWKINS STREET LEADING TO N2. PROCEED<br>ROVED TAXI RANK IN KWAMBOTHO. OFFLOAD, LOAD AND RETURN ALONG THE FORWARD                                 |  |
| 12.14 | 22026D22026D0  | 0052015 - HARDING TO SANTOMBE   |  |  |
|       | STREET UNTIL   | APPROACHING LIVINGSTONE / HAWKINS S<br>TURN RIGHT (EAST), PROCEED INTO APP  | FIELD STREET UPON REACHING THE INTERSECTION, TURN LEFT INTO LIVINGSTONE<br>STREET INTERSECTION, TURN RIGHT INTO HAWKINS STREET LEADING TO N2. PROCEED<br>ROVED TAXI RANK IN SANTOMBE. OFFLOAD, LOAD AND RETURN ALONG THE FORWARD                                     |  |
| 12.15 | 22026D22026D0  | 0052016 - HARDING TAXI RANK TO NYUSW  | Α.   |  |
|       | STREET UNTIL   | YOU APPROACH THE LIVINGSTONE / HAWI   | FIELD STREET UPON REACHING THE INTERSECTION, YOU TURN LEFT INTO LIVINGSTONE<br>KINS STREET INTERSECTION; TURN RIGHT INTO HAWKINS STREET LEADING TO N2.<br>INTO APPROVED TAXI RANK IN NYUSWA. OFFLOAD, LOAD AND RETURN ALONG THE                                      |  |
| 12.16 | 22026D22026D0  | 0052017 - HARDING TO RIETVLEI   |  |  |
|       | STREET UNTIL ALONG N2 AND  | APPROACHING THE LIVINGSTONE/HAWKIN  | FIELD STREET UPON REACHING THE INTERSECTION, TURN LEFT INTO LIVINGSTONE<br>IS STREET INTERSECTION; TURN RIGHT INTO HAWKINS STREET LEADING TO N2. PROCEED<br>JOIN R56 (MANUBER) AND TURN RIGHT AND PROCEED INTO APPROVED TAXI RANK IN<br>WVARD ROUTE IN REVERSE.      |  |
| 12.17 | 22026D22026D0  | 0052018 - HARDING TO NGUNJINI   |  |  |
|       | FROM APPROVED TAXI RANK IN HARDING TURN LEFT TO FIELD STREET UPON REACHING THE INTERSECTION, YOU TURN LEFT INTO LIVINGSTONE<br>STREET UNTIL YOU APPROACH THE LIVINGSTONE / HAWKINS STREET INTERSECTION; TURN RIGHT INTO HAWKINS STREET LEADING TO N2.<br>PROCEED ALONG N2 AND TURN LEFT AND PROCEED UNTIL YOU TURN TO THE RIGHT AT SINGISI ROAD AND PROCEED INTO APPROVED TAXI RANK<br>IN NGUNGINI. OFFLOAD, LOAD AND RETURN ALONG THE FORWARD ROUTE IN REVERSE.   |   |  |  |
| 12.18 | 22026D22026D0  | 0052019 - HARDING TO KWA-GQIGQA   |  |  |
|       | UNTIL APPROAD  | CHING THE LIVINGSTONE / HAWKINS STRE  | FIELD STREET UPON REACHING THE INTERSECTION, LEFT INTO LIVINGSTONE STREET<br>ET INTERSECTION, TURN RIGHT INTO HAWKINS STREET LEADING TO N2. AT HAWKINS<br>D UNTIL YOU TURN TO THE LEFT TO KWA-GQIGQA ROAD P327 AND PROCEED INTO<br>ONG THE FORWARD ROUTE IN REVERSE. |  |
| 12.19 | 22026D22026D0  | 0052020 - HARDING TO KWAMACHI   |  |  |
|       | LEFT INTO LIVIN<br>ROAD UNTIL YO   | <b>IGSTONE STREET UNTIL YOU APPROACH</b>                                    | ) STREET UPON REACHING THE LIVINGSTONE / FIELD STREET INTERSECTION, YOU TURN<br>THE LIVINGSTONE / HAWKINS STREET YOU TURN TO THE LEFT AND PROCEED WITH BIZANA<br>D P58 AND PROCEED INTO APPROVED TAXI RANK. OFFLOAD, LOAD AND RETURN ALONG                           |  |
| 12.20 | 22026D22026D0  | 0052021 - HARDING TO UMZIMKHULU.  |  |  |
|       |  | ED TAXI RANK IN HARDING PROCEED ALO<br>O AND RETURN ALONG THE FORWARD RO    | NG HAWKINS STREET INTO N2, JOIN R56 TO APPROVED TAXI RANK UMZIMKHULU.<br>IUTE IN REVERSE.  |  |
| 12.21 |  | 0052022 - HARDING TO BIZANA.  |  |  |
|       |  | PROVED TAXI RANK IN BIZANA IN THE EAS                                       | SHAWKINS STREET INTO N2, PROCEED UNTIL YOU JOIN GUNDRIFT/BIZANA, AND TURN LEFT<br>STERN CAPE. OFFLOAD, LOAD AND RETURN ALONG THE FORWARD ROUTE FORWARD   |  |
| 12.22 | THEN TURN LEF  |   | HARDING PROCEED ALONG HAWKINS STREET INTO N2, PROCEED TOWARDS KOKSTAD<br>T INTO R61 (PHAKADE) PROCEED INTO APPROVED TAXI RANK IN FLAGSTAFF.<br>UTE IN REVERSE.   |  |
|       | ALTERNATIVEL'<br>HARDING.  | Y: TURN AT MAGUSHENI (R61) TOWARDS E  | BIZANA, TURN LEFT AND JOIN HARDING ROAD AT THE NOMLACU TURN OFF PROCEED TO   |  |
| 12.23 | 22026D2026D00052025 - FROM APPROVED TAXI RANK IN HARDING PROCEED ALONG HAWKINS STREET INTO N2, PROCEED AND PASS KOKSTAD<br>AND TURN LEFT TOWARDS UMTATA AND TURN LEFT INTO R61 (PHAKADE) PROCEDD AND TURN RIGHT AT MAGUSHENI AND PROCEED TO<br>FLAGSTAFF (DROP OFF), PROCEED ALONG R61 TO LUSIKISIKI TAXI RANK. OFFLOAD, LOAD AND RETURN ALONG THE FORWARD ROUTE IN REVERSE.<br>ALTERNATIVELY TURN AT MAGUSHENI (R61) TOWARDS BIZANA, TURN LEFT AND JOIN HARDING ROAD AT THE NOMLACU TURN OFF AND PROCEED<br>TO HARDING. |   |  |  |
| 12.24 | 22026D22067A1  | 0052006 - HARDING TO PORT SHEPSTONE   |  |  |
|       | UNTIL APPROAG<br>ALONG N2, TUR   | CHING THE LIVINGSTONE / HAWKINS STRE  | D STREET UPON REACHING THE INTERSECTION, TURN LEFT INTO LIVINGSTONE STREET<br>EET INTERSECTION, AND TURN RIGHT INTO HAWKINS STREET LEADING TO N2. PROCEED<br>D APPROVED TAXI RANK IN PORT SHEPSTONE. OFFLOAD, LOAD AND RETURN ALONG THE                              |  |



| ×.          |  | 4   |  |  |  |
|-------------|--|---|--|--|--|
| 2           |  | transport   |  | GAZETTE  |  |
| 2           |  | Department:<br>Transport  |  | LGKZNG48-2023-MAR  |  |
|             |  | Province of KwaZulu-Natal   |  | REGION: ALL  |  |
| 1)          | Application Nur  | nber: APP0151176  | 2)   | Gazette Number: LGKZNG48-2023-MAR  |  |
| 3)          | Applicant: DD M<br>ID NO. 60102202   |   | 4)   | Applicant Address:<br>P O BOX 475  |  |
|             |  | MBANANI TAXI ASSOCIATION(KZN)   |  | MARGATE  |  |
|             |  |   |  | 4275   |  |
| 5)          | Existing Licence<br>ID NO. NOT APP   | e Holder: NOT APPLICABLE<br>PLICABLE  | 6)   | Existing Licence Holder Address:<br>NOT APPLICABLE   |  |
|             |  |   |  |  |  |
| 7)          | Type of applicat   | tion: NEW OPERATING LICENCE   | 8)   | Operating Licence Number: NOTAVAILABLE   |  |
| 9)          | Vehicle Type: M  |   | 10)  | 1 X 15 (SEATED) + 0 (STANDING)   |  |
| 11)<br>12.1 | Region: UGU-O  | 0055171 - PORT EDWARD TO PORT SHEPSTONE   |  |  |  |
| 12.1        |  |   |  |  |  |
|             | DRIVE - GOLDEI<br>SEA PROCEED I<br>WITH MARINE D<br>MCDONALDS FA<br>INTERSECTION,<br>SHEPSTONE, TU   | N MOON, DROP OFF IN MARINE DRIVE - UVONGC<br>MARINE DRIVE R61 TOWARDS SHELLY BEACH, S<br>RIVE, STOP AND PICK UP IN MARINE DRIVE (OLL<br>RRM, STOP AND DROP OFF AT PORT SHEPSTON)<br>TURN LEFT IN BAZELY ROAD, TURN LEFT IN CO<br>JRN LEFT IN RYDER STREET ACROSS NELSON N   | D BUS STOP UVONG<br>STOP AT ABRIE SPIE<br>D DRIVE-IN), PROCE<br>E TECHNIKON PROC<br>INNER STREET, TUR<br>MANDELA DRIVE INT                       | IVE TOWARDS SHELLEY BEACH, MANABA PICK UP ON MARINE<br>O - MARINE DRIVE PICK UP AND DROP OFF AT ST. MICHAEL-ON-<br>S MARINE DRIVE AT PICK UP AND DROP OFF ZONE PROCEED<br>ED WITH MARINE DRIVE-PICK UP AND DROP OFF AT OLD<br>SEED WITH THE R&I - TURN RIGHT AT QUARRY ROAD<br>N RIGHT IN MCARTHUR STREET, TURN RIGHT IN DENNIS<br>O PORT SHEPSTONE TAXI RANK SAME ROUTE BACK.   |  |
| 12.2        | 2206FG22067A0  | 0194261 - PORT EDWARD TO PORT SHEPSTONE   |  |  |  |
|             | PICK UP AND DF<br>DROP OFF MAR<br>ALFORD ROAD J<br>STOP, PROCEEI<br>AT ST MICHAEL<br>DONALDS FARM<br>LEFT IN BAZLEY<br>RYDER STREET  | ROP OFF AT MUNSTER, PROCEED TO TRAFALGA<br>INA BEACH PROCEED TOWARDS SOUTHBROOM<br>AND TURN RIGHT WITH ALFORD TO R620, PROC<br>D WITH MARINE DRIVE UVONGO PICK UP AND D<br>S, PROCEED TO SHELLY BEACH STOP AT ABRI S<br>I STOP AND DROP OFF PORT SHEPSTONE TECH<br>' ROAD TURN LEFT INTO CORNNER ROAD TURN  | AR PICK UP AND DRO<br>I BUS STOP PICK UP<br>EED WITH R620 MAF<br>DROP OFF UVONGO<br>SPIES PICK UP AND I<br>HNIKON PROCEED W<br>RIGHT IN MC ARTHU | N LEFT TO R61 AND PROCEED WITH R61 TOWARDS MUNSTER<br>OP OFF AND PROCEED TOWARDS SAN LAMEER PICK UP AND<br>AND DROP. PROCEED STRAIGHT WITH R61, TURN LEFT TO<br>RINE DRIVE TO MANABA PICK UP AND DROP OFF AT MANABA BUS<br>BUS STOP, PROCEED TO ST MICHAELS PICK UP AND DROP OFF<br>OROP OFF, PROCEED WITH MARINE DRIVE TOWARDS MC<br>ITH R61TURN RIGHT AT QUARRY ROAD INTERSECTION TURN<br>JR STREET TURN RIGHT IN DENNIS SHEPSTONE TURN LEFT IN<br>IME ROUTE BACK TO PORT EDWARD.(CHANGE OF STARTING |  |
| 12.3        | 2206FG2206EZ00055162 - MARGATE TO PORT EDWARD  |   |  |  |  |
|             | FROM MARGATE TAXI RANK TURN LEFT TO MARINE DRIVE,PICK UP AT VILLA DEL SOL,TURN RIGHT ALFORD AVENUE 61 - TURN LEFT R61 TOLL<br>ROAD, PROCEED WITH TOLL THROUGH SOUTHBHROOM,PICK UP AND DROP OFF SOUTHBROOM,PROCEED ALDNG R620 TOWARDS PORT<br>EDWARD,PICK UP AND DROPOFF AT SAN LAMEER,PROCEED ON THE R620 TOWARDS TRAFALGAR,PICK AND DROP OFF AT TRAFALGAR PROCEED ON<br>THE R620 TOWARDS MUNSTER,PICK UP AND DROP OFF AT MUNSTER,PROCEED ON THE R620 PICK UP AND DROP OFF AT IZINGOLWENI TURN<br>OFF,PROCEED R620 TOWARDS PORT EDWARDS SAME ROUTE BACK TO MARGATE.                              |   |  |  |  |
| 12.4        | 2206FG2206FK0  | 0055163 - 2. PORT EDWARD /IZINGOLWENI/BRAE  | MER/MARGATE ROU  | JTE.   |  |
|             | FROM BRAEMAR ROAD, IZINGOLWENI, PORT EDWARD, TURN LEFT INTO BRAEMAR ROAD, PROCEED ALONG BRAEMAR ROAD TOWARDS<br>IZINGOLWENI, TURN RIGHT - GRAVEL ROAD BRAEMAR/ NZIMANDE ROAD, ENKONENI STORE-DROP OFF AND PICK UP, PROCEED ALONG GRAVEL<br>ROAD- ENKOMENI TOWARDS NZIMANDE, PROCEED ALONG PASS ENTABENI SCHOOL, PROCEED SOMBISI STORE, TURN LEFT D861 TO WOZA<br>PROCEED TO BAMBULA TAXI RANK TONGAAT ROAD TOWARDS PORT EDWARD PROCEED PAST TONGASI SCHOOL, TONGASI TAXI RANK,BALUNA<br>ROAD TURN RIGHT TOWARDS PORT EDWARD TAXI RANK SAME ROUTE BACK.   |   |  |  |  |
| 12.5        | 2206FG2206FQ00055164 - PORT EDWARD TO WOZA<br>FROM PORT EDWARD TAXI RANK TURN RIGHT INTO MAIN ROAD ROBOTS PROCEED R61 TOLL TOWARDS MARGATE, PROCEED R61 PAST PALM<br>BEACH, TURN LEFT TOWARDS IZINGOLWENI, NZIMAKWE ROAD - TAR ROAD PROCEED TO THE OLD MUNSTER ROAD – MUNSTER SHOPPING CENTRE,<br>TURN RIGHT INTO IZINGOLWENI GRAVEL ROAD PASS JERICO STORE, PICK UP AND DROP OFF AT GATE STORE, TONGASI ROAD D1097,TURN RIGHT<br>D0861 - WOZA ROAD PROCEED STRAIGHT ALONG WOZA ROAD, TURN LEFT TO PORT EDWARD TAXI RANK.  |   |  |  |  |
| 12.6        | 2206FG220BGG00194259 - PORT EDWARD TO WOZA / NZIMAKWE ROUTE.   |   |  |  |  |
|             | TURN LEFT TOV  | FROM PORT EDWARD TAXI RANK TURN RIGHT INTO MAIN ROAD ROBOT, PROCEED R61 TOLL TOWARDS MARGATE, PROCEED R61 PALM BEACH,<br>TURN LEFT TOWARDS IZINGOLWENI. NZIMAKWE ROADTARR ROAD, PROCEED TO MUNSTER ROAD ?MUNSTER SHOPPING CENTRE, TURN RIGHT<br>INTO IZINGOLWENI GRAVEL ROAD PASS JERICHO STORE PICK UP AND DROP OFF AT GATE STORE, THONGASI ROAD D1097, TURN RIGHT D0861-<br>WOZA ROAD, PROCEED STRAIGHT ALONG WOZA ROADD, TURN LEFT TO PORT EDWARD TAXI RANK. |  |  |  |
| 12.7        | 2206FG220BGG   | 00194260 - PORT EDWARD - XOLO/ GCILIMA ROU  | ſΤΕ  |  |  |
|             | FROM PORT EDWARD / XOLO/ GCILIMA ROUTEPORT EDWARD TAXI RANK TOWARDS XOLO ROUTE TRIBAL AREA, PORT EDWARD/ IZINGOLWENI TARR<br>ROAD, TURN RIGHT PENDUKA TOWARDS GCILIMA AND MARGATE TAXI RANK, PROCEED WITH GRAVEL ROAD PENDUKA MANZAMHLOPHE GRAVEL<br>ROAD, PROCEED PASS JABULANI STORE D1095 GRAVEL XOLO SERVICE GRAVEL ROAD, PROCEED ALONG TOWARDS GCILIMA, KWA MKHIZE STORE ?<br>DROP OFF AND PICK UP, TURN LEFT TO D1092 NKOTHANENI, TURN AROUND AT NKOTHANENI/THUTHUKA TAXI RANK, TURN RIGHT OKHUSHWINI<br>GRAVEL ROAD, THOKOTHE ROAD SERVICE DELIHLAZO TAXI RANK, TURN AROUND SAME BACK.    |   |  |  |  |
| 12.8        | 220BGG2206EZ0  | 00194262 - PORT EDWARD TO MARGATE.  |  |  |  |
|             | PICK UP AND DF<br>DROP OFF MAR<br>ALFORD ROAD  | ROP OFF AT MUNSTER, PROCEED TO TRAFALGA<br>INA BEACH PROCEED TOWARDS SOUTHBROOM<br>AND TURN RIGHT WITH ALFORD TO R620, PROCI  | AR PICK UP AND DRO<br>M BUS STOP PICK UP<br>EED WITH R620 TO E   | IN LEFT TO R61 AND PROCEED WITH R61 TOWARDS MUNSTER<br>OP OFF AND PROCEED TOWARDS SAN LAMEER PICK UP AND<br>2 AND DROP OFF, PROCEED STRAIGHT WITH R61, TURN LEFT TO<br>EMOYENI TAXI RANK, SAME ROUTE BACK TO THE RANK.   |  |
| 12.9        | 220BGG2206FG   | 00194258 - PORT EDWARD / BRAEMAR/IZINGOLW   | /ENI/ MARGATE ROL  | JTE  |  |
|             | STARTING POINT – BREAMER ROAD, IZINGOLWENI, PORT EDWARD TURN LEFT INTO BREAMER ROAD. PROCEED ALONG BREAMER ROAD TOWARDS<br>IZINGOLWENI, TURN RIGHT- GRAVEL ROAD BREAMER /NZIMAKWE ROAD, ENKONENI STORE- DROP OFF AND PICK UP, PROCEED ALONG GRAVEL<br>ROAD – ENKONENI TOWARDS NZIMAKWE, PROCEED ALONG, PASS ENTABENI SCHOOL, PROCEED SOMPISI STORE, TURN LEFT D861 TO WOZA,<br>PROCEED TO BHAMBULA TAXI RANK, THONGASI ROAD TOWARDS PORT EDWARD, PROCEED PASS THONGASI SCHOOL, THONGASI SCHOOL, THONGASI TAXI RANK,<br>BALULA ROAD, TURN RIGHT TOWARDS PORT EDWARD TAXI RANK, SAME ROUTINE BACK. |   |  |  |  |



GAZETTE

LGKZNG48-2023-MAR

**REGION: ALL** 

KZPRERC2807320 - PORT EDWARD TO WOZA (ALTERNATIVE ROUTE) FROM WOZA NKONENI SPORTS FIELD PROCEED TO WOZA PICK AND DROP OFF KWANDELU, PROCEED TO MSINSINI PICK AND DROP OFF, PROCEED ALONG D0861 TURN LEFT P69 DROP OFF KWAMHAMBULA, TURN RIGHT D1097, PROCEED ALONG PICK AND DROP AT THONGATHI BUS STOP, TURN RIGHT INTO R61, PROCEED TO LEISURE BAY PICK AND DROP, THEN PROCEED TO PORT EDWARD AT THE ROBOT TURN RIGHT TO IZINGOLWENI AND TURN LEFT TO PORT EDWARD TAXI RANK AND RETURN BACK USING THE SAME ROUTE.

|       |   | <b>transport</b> Department: Transport Province of KwaZulu-Natal |                   | <b>GAZETTE</b><br>LGKZNG48-2023-MAR<br>REGION: ALL   |  |
|-------|---|--|-------------------|--|--|
| 1)    | Application Nun   | nber: APP0151179   | 2)                | Gazette Number: LGKZNG48-2023-MAR  |  |
| 3)    | Applicant: ZS M<br>ID NO. 72102953  | XHOKOZO  | 2)<br>4)          | Applicant Address:<br>PO BOX 323<br>HARDING  |  |
| 5)    | Existing Licence<br>ID NO. NOT APF  | e <b>Holder:</b> NOT APPLICABLE<br>PLICABLE                      | 6)                | 4080<br>Existing Licence Holder Address:<br>NOT APPLICABLE   |  |
| 7)    | Type of applicat  | ion: NEW OPERATING LICENCE                                       | 8)                | Operating Licence Number: NOTAVAILABLE   |  |
| 9)    | Vehicle Type: M   | INIBUS   | 10)               | 1 X 15 (SEATED) + 0 (STANDING)   |  |
| 11)   | Region: UGU-O   | GWINI  |                   |  |  |
| 12.1  | 2100HE32019O1   | 0150038 - HARDING TO MATATIELE                                   |                   |  |  |
|       | LIVINGSTONE S<br>AT N2 TURN TO  | TREET UNTIL YOU APPROACH LIVINGSTONE HAW                         | KINS STREET INTE  | ET, UPON REACHING THE INTERSECTION TURN LEFT INTO<br>RSECTION, TURN RIGHT INTO HAWKINS STREET LEADING TO N2,<br>FF – LOAD ) PROCEED UNTIL YOU REACH MATATIELE TAXI RANK                |  |
| 12.2  | 2100HE61002P1   | 0150056 - HARDING TO CARLETONVILLE (NW)                          |                   |  |  |
|       | LIVINGSTONE S<br>AT N2 JOIN R56.  | TREET UNTIL YOU APPROACH LIVINGSTONE /HAW                        | KINS STREET INT   | UPON REACHING THE INTERSECTION TURN LEFT INTO<br>ERSECTION, TURN RIGHT INTO HAWKINS STREET LEADING TO N2<br>LERS, VEREENINING (DROP & PASS), JOIN M2 TO CARTONVILLE<br>THE SAME ROUTE. |  |
| 12.3  |   | 0150059 - HARDING TO ORKNEY                                      |                   |  |  |
|       | FROM APPROVED TAXI RANK IN HARDING EXIT AND TURN LEFT TO FIELD STREET, UPON REACHING THE INTERSECTION TURN LEFT INTO<br>LIVINGSTONE STREET UNTIL YOU APPROACH LIVINGSTONE / HAWKINS STREET INTERSECTION, TURN RIGHT INTO HAWKINS STREET LEADING TO<br>N2, AT N2 JOIN R56 PASS UMZIMKULU, IXOPO, RICHMOND, PIETERMARITZBURG (DROP AND PASS), JOIN THE N3 PASS HOWICK, MOOI RIVER,<br>HARRISMITH, TURN TOWARDS BETLEHEM, PASS BETLEHEM, LANDRY& KROONSTAD AND STRAIGHT TO THE TAXI RANK IN ORKNEY AND USE THE<br>SAME ROUTE ON RETURN.  |  |                   |  |  |
| 12.4  |   | 150055 - HARDING TO RUSTENBURG                                   |                   |  |  |
|       | FROM APPROVED TAXI RANK IN HARDING EXIT AND TURN LEFT TO FIELD STREET, UPON REACHING THE INTERSECTION TURN LEFT INTO<br>LIVINGSTONE STREET UNTIL YOU APPROACH LIVINGSTONE / HAWKINS STREET INTERSECTION, TURN RIGHT INTO HAWKINS STREET LEADING N2 AT<br>N2 JOIN R56, PASS UMZIMKULU, IXOPO, RICHMOND, PIETERMARITZBURG (DROP AND PASS), JOIN N3 TO JOHANNESBURG PROCEED UNTIL YOU JOIN<br>N1 NORTH GOING PASS BOKSBURG, JOIN N1 TO PRETORIA TURN INTO R562, PROCEED UNTIL JOINING R511 PROCEED TO N4 TO RUSTENBURG TAXI<br>RANK AND USE THE SAME ROUTE ON RETURN.  |  |                   |  |  |
| 12.5  | 22026D11008Z10  | 0052026 - HARDING TO JOHANNESBURG                                |                   |  |  |
|       | 21. FROM APPROVED TAXI RANK HARDING PROCEED ALONG HAWKINS STREET INTO N2, JOIN R56, PASS UMZIMKHULU, RICHMOND, THORNVILLE,<br>AND JOIN ALEXANDRA ROAD INTO COMMERCIAL STREET IN PIETERMARITZBURG, JOIN N3 AND PASS HOWICK, MOOI RIVER, HARRISMITH, WARDEN,<br>VILLIERS, HEIDELBERG, BOKSBURG, SPRUIT, ALBERTON AND JOINING M2 TO RISSIK STREET AND TURN RIGHT INTO DE VILLIERS IN JOHANNESBURG<br>PARK CITY TAXI RANK AND PROCEED INTO APPROVED TAXI RANK IN JOHANNESBURG. OFFLOAD, LOAD AND RETURN ALONG THE FORWARD ROUTE<br>IN REVERSE.  |  |                   |  |  |
| 12.6  | _   | 0052004 - HARDING TAXI RANK TO DURBAN.                           |                   |  |  |
|       | APPROVED TAXI RANK IN HARDING, TURN LEFT TO FIELD STREET UPON REACHING THE INTERSECTION, TURN LEFT INTO LIVINGSTONE STREET<br>UNTIL APPROACHING LIVINGSTONE / HAWKINS STREET INTERSECTION, TURN RIGHT INTO HAWKINS STREET LEADING TO N2. PROCEED ALONG N2<br>AND TURN TO THE RIGHT (EAST) PROCEED AND TURN LEFT INTO JOYNER ROAD, TURN LEFT INTO PROSPECTON ROAD, TURN RIGHT TO WILCOX<br>ROAD, TURN RIGHT TO OLD MAIN ROAD (TE HUIS), TURN RIGHT TO MOBENI ROAD JOIN HIMALAYAS ROAD (PENDLEBURY ROAD), TO RANK 59A<br>(OFFLOAD & LOAD), (SWINTON ROAD), PROCEED TO N2 UNTIL YOU JOIN SMITH STREET, WARWICK AVENUE, OLD DUTCH ROAD, CENTENARY UNTIL<br>YOU JOIN SMITH STREET, WARWICK AVENUE, OLD DUTCH ROAD, CENTENARY UNTIL YOU REACH RANK B. OFFLOAD, LOAD AND RETURN ALONG THE<br>FORWARD ROUTE IN REVERSE. |  |                   |  |  |
| 12.7  | 22026D22024E10  | 0052009 - HARDING TAXI RANK TO KOKSTAD.                          |                   |  |  |
|       | STREET UNTIL Y<br>PROCEED ALON  | OU APPROACH THE LIVINGSTONE / HAWKINS STR                        | REET INTERSECTION | ACHING THE INTERSECTION, TURN LEFT INTO LIVINGSTONE<br>ON TURN RIGHT INTO HAWKINS STREET LEADING TO N2.<br>IVED TAXI RANK IN KOKSTAD TAXI RANK OFFLOAD, LOAD AND                       |  |
| 12.8  |   | 0052007 - HARDING TAXI RANK TO IZINGOLWENI.                      |                   |  |  |
|       | FROM APPROVED TAXI RANK IN HARDING, TURN LEFT INTO FIELD STREET UPON REACHING THE INTERSECTION YOU TURN LEFT INTO LIVINGSTONE<br>STREET UNTIL YOU APPROACH THE LIVINGSTONE / HAWKINS STREET INTERSECTION; TURN RIGHT INTO HAWKINS STREET LEADING TO N2.<br>PROCEED ALONG N2AND TURN TO THE RIGHT (EAST) PROCEED UNTIL YOU TURN TO THE RIGHT INTO APPROVED TAXI RANK IN IZINGOLWENI.<br>OFFLOAD, LOAD AND RETURN ALONG THE FORWARD ROUTE IN REVERSE.   |  |                   |  |  |
| 12.9  | 22026D22026D00  | 0052010 - HARDING TAXI RANK TO EGUGWINI.                         |                   |  |  |
|       | STREET UNTIL A<br>PROCEED ALON  | APPROACHING THE LIVINGSTONE / HAWKINS STRE                       | ET INTERSECTIO    | CHING THE INTERSECTION, TURN LEFT INTO LIVINGSTONE<br>N; TURN RIGHT INTO HAWKINS STREET LEADING TO N2.<br>E LEFT TO UMZIIMKULU ROAD AND PROCEED INTO APPROVED<br>TE IN REVERSE.        |  |
| 12.10 | 22026D22026D00052011 - HARDING TO KWA-JALI<br>FROM APPROVED TAXI RANK IN HARDING TURN LEFT TO FIELD STREET UPON REACHING THE INTERSECTION, TURN LEFT INTO LIVINGSTONE<br>STREET UNTIL APPROACHING THE LIVINGSTONE / HAWKINS STREET INTERSECTION; AND TURN RIGHT INTO HAWKINS STREET LEADING TO N2.<br>PROCEED ALONG N2 AND TURN LEFT (WEST), PROCEED UNTIL TURNING TO THE LEFT (WEZA ROAD), PROCEED AGAIN INTO APPROVED TAXI RANK<br>IN KWA-JALI (D862). OFFLOAD, LOAD AND RETURN ALONG THE FORWARD ROUTE IN REVERSE.   |  |                   |  |  |

|       |  | <b>transport</b><br>Department:<br>Transport                                     | GAZETTE<br>LGKZNG48-2023-MAR<br>REGION: ALL  |  |
|-------|--|--|--|--|
|       | Static Long  | Province of KwaZulu-Natal  | REGION. ALL  |  |
| 12.11 | FROM APPROVE   | APPROACHING THE LIVINGSTONE / HAWKINS<br>TURN LEFT (WEST) PROCEEDS INTO APPRO    | ELD STREET UPON REACHING THE INTERSECTION, YOU TURN LEFT INTO LIVINGSTONE<br>S STREET INTERSECTION; TURN RIGHT INTO HAWKINS STREET LEADING TO N2. PROCEED<br>DVED TAXI RANK IN IKHWEZI (WEZA ROAD). OFFLOAD, LOAD AND RETURN ALONG THE                         |  |
| 12.12 | 22026D22026D0  | 0052013 - HARDING TAXI RANK TO WEZA SA   | WMILL.   |  |
|       | STREET UNTIL   | YOU APPROACH THE LIVINGSTONE / HAWKIN<br>IG N2 AND TURN LEFT (WEZA ROAD) INTO A  | ELD STREET UPON REACHING THE INTERSECTION, TURN LEFT INTO LIVINGSTONE<br>IS STREET INTERSECTION; TURN RIGHT INTO HAWKINS STREET LEADING TO N2.<br>PPROVED TAXI RANK IN SAWMILL. OFFLOAD, LOAD AND RETURN ALONG THE FORWARD                                     |  |
| 12.13 | 22026D22026D0  | 0052014 - HARDING TAXI RANK TO KWA MBC   | THO.   |  |
|       | STREET UNTIL A   | APPROACHING THE LIVINGSTONE / HAWKINS<br>TURN RIGHT (EAST), PROCEED INTO APPRO   | ELD STREET UPON REACHING THE INTERSECTION TURN LEFT INTO LIVINGSTONE<br>S STREET INTERSECTION, TURN RIGHT INTO HAWKINS STREET LEADING TO N2. PROCEED<br>IVED TAXI RANK IN KWAMBOTHO. OFFLOAD, LOAD AND RETURN ALONG THE FORWARD                                |  |
| 12.14 | 22026D22026D0  | 0052015 - HARDING TO SANTOMBE  |  |  |
|       | STREET UNTIL A   | APPROACHING LIVINGSTONE / HAWKINS STE<br>TURN RIGHT (EAST), PROCEED INTO APPRO   | ELD STREET UPON REACHING THE INTERSECTION, TURN LEFT INTO LIVINGSTONE<br>REET INTERSECTION, TURN RIGHT INTO HAWKINS STREET LEADING TO N2. PROCEED<br>IVED TAXI RANK IN SANTOMBE. OFFLOAD, LOAD AND RETURN ALONG THE FORWARD                                    |  |
| 12.15 | 22026D22026D0  | 0052016 - HARDING TAXI RANK TO NYUSWA.   |  |  |
|       | STREET UNTIL   | YOU APPROACH THE LIVINGSTONE / HAWKIN<br>IG N2 AND TURN RIGHT (EAST), PROCEED IN | ELD STREET UPON REACHING THE INTERSECTION, YOU TURN LEFT INTO LIVINGSTONE<br>NS STREET INTERSECTION; TURN RIGHT INTO HAWKINS STREET LEADING TO N2.<br>ITO APPROVED TAXI RANK IN NYUSWA. OFFLOAD, LOAD AND RETURN ALONG THE                                     |  |
| 12.16 | 22026D22026D0  | 0052017 - HARDING TO RIETVLEI  |  |  |
|       | STREET UNTIL A<br>ALONG N2 AND   | APPROACHING THE LIVINGSTONE/HAWKINS  | ELD STREET UPON REACHING THE INTERSECTION, TURN LEFT INTO LIVINGSTONE<br>STREET INTERSECTION; TURN RIGHT INTO HAWKINS STREET LEADING TO N2. PROCEED<br>DIN R56 (MANUBER) AND TURN RIGHT AND PROCEED INTO APPROVED TAXI RANK IN<br>ARD ROUTE IN REVERSE.        |  |
| 12.17 | 22026D22026D0  | 0052018 - HARDING TO NGUNJINI  |  |  |
|       | FROM APPROVED TAXI RANK IN HARDING TURN LEFT TO FIELD STREET UPON REACHING THE INTERSECTION, YOU TURN LEFT INTO LIVINGSTONE<br>STREET UNTIL YOU APPROACH THE LIVINGSTONE / HAWKINS STREET INTERSECTION; TURN RIGHT INTO HAWKINS STREET LEADING TO N2.<br>PROCEED ALONG N2 AND TURN LEFT AND PROCEED UNTIL YOU TURN TO THE RIGHT AT SINGISI ROAD AND PROCEED INTO APPROVED TAXI RANK<br>IN NGUNGINI. OFFLOAD, LOAD AND RETURN ALONG THE FORWARD ROUTE IN REVERSE.   |  |  |  |
| 12.18 | 22026D22026D0  | 0052019 - HARDING TO KWA-GQIGQA  |  |  |
|       | UNTIL APPROAD  | CHING THE LIVINGSTONE / HAWKINS STREE  | ELD STREET UPON REACHING THE INTERSECTION, LEFT INTO LIVINGSTONE STREET<br>I INTERSECTION, TURN RIGHT INTO HAWKINS STREET LEADING TO N2. AT HAWKINS<br>INTIL YOU TURN TO THE LEFT TO KWA-GQIGQA ROAD P327 AND PROCEED INTO<br>IG THE FORWARD ROUTE IN REVERSE. |  |
| 12.19 | 22026D22026D0  | 0052020 - HARDING TO KWAMACHI  |  |  |
|       | LEFT INTO LIVIN<br>ROAD UNTIL YO   | IGSTONE STREET UNTIL YOU APPROACH TH   | TREET UPON REACHING THE LIVINGSTONE / FIELD STREET INTERSECTION, YOU TURN<br>HE LIVINGSTONE / HAWKINS STREET YOU TURN TO THE LEFT AND PROCEED WITH BIZANA<br>P58 AND PROCEED INTO APPROVED TAXI RANK. OFFLOAD, LOAD AND RETURN ALONG                           |  |
| 12.20 | 22026D22026D0  | 0052021 - HARDING TO UMZIMKHULU.   |  |  |
|       |  | ED TAXI RANK IN HARDING PROCEED ALONG<br>AND RETURN ALONG THE FORWARD ROUT       | S HAWKINS STREET INTO N2, JOIN R56 TO APPROVED TAXI RANK UMZIMKHULU.<br>TE IN REVERSE.   |  |
| 12.21 |  | 0052022 - HARDING TO BIZANA.   |  |  |
|       |  | PROVED TAXI RANK IN BIZANA IN THE EAST   | AWKINS STREET INTO N2, PROCEED UNTIL YOU JOIN GUNDRIFT/BIZANA, AND TURN LEFT<br>ERN CAPE. OFFLOAD, LOAD AND RETURN ALONG THE FORWARD ROUTE FORWARD   |  |
| 12.22 | THEN TURN LEF  |  | ARDING PROCEED ALONG HAWKINS STREET INTO N2, PROCEED TOWARDS KOKSTAD<br>NTO R61 (PHAKADE) PROCEED INTO APPROVED TAXI RANK IN FLAGSTAFF.<br>TE IN REVERSE.  |  |
|       | ALTERNATIVEL   | (: TURN AT MAGUSHENI (R61) TOWARDS BIZ   | ANA, TURN LEFT AND JOIN HARDING ROAD AT THE NOMLACU TURN OFF PROCEED TO  |  |
| 12.23 | 2026D22026D00052025 - FROM APPROVED TAXI RANK IN HARDING PROCEED ALONG HAWKINS STREET INTO N2, PROCEED AND PASS KOKSTAD<br>AND TURN LEFT TOWARDS UMTATA AND TURN LEFT INTO R61 (PHAKADE) PROCEDD AND TURN RIGHT AT MAGUSHENI AND PROCEED TO<br>FLAGSTAFF (DROP OFF), PROCEED ALONG R61 TO LUSIKISIKI TAXI RANK. OFFLOAD, LOAD AND RETURN ALONG THE FORWARD ROUTE IN REVERSE.<br>ALTERNATIVELY TURN AT MAGUSHENI (R61) TOWARDS BIZANA, TURN LEFT AND JOIN HARDING ROAD AT THE NOMLACU TURN OFF AND PROCEED<br>TO HARDING. |  |  |  |
| 12.24 | 22026D22067A10   | 0052006 - HARDING TO PORT SHEPSTONE  |  |  |
|       | UNTIL APPROAD<br>ALONG N2, TUR   | CHING THE LIVINGSTONE / HAWKINS STREE  | STREET UPON REACHING THE INTERSECTION, TURN LEFT INTO LIVINGSTONE STREET<br>I INTERSECTION, AND TURN RIGHT INTO HAWKINS STREET LEADING TO N2. PROCEED<br>APPROVED TAXI RANK IN PORT SHEPSTONE. OFFLOAD, LOAD AND RETURN ALONG THE                              |  |

|       |                | transport   |  |  |
|-------|----------------|---|--|--|
|       |                | Department:<br>Transport<br><b>Province of KwaZulu-Natal</b>  |  |  |
| 12.25 | 22026D22068T10 | 052008 - HARDING TAXI RANK TO PIETERMARITZBURG.   |  |  |
|       | APPROACHING    | TAXI RANK, TURN LEFT TO FIELD STREET, UPON REACHING THE<br>THE LIVINGSTONE / HAWKINS STREET INTERSECTION AND TURN<br>OCEED UNTIL TURNING RIGHT TO R56. PROCEED ALONG R56 AN |  |  |

GAZETTE

LGKZNG48-2023-MAR

REGION: ALL

FROM HARDING TAXI RANK, TURN LEFT TO FIELD STREET, UPON REACHING THE INTERSECTION, TURN LEFT INTO LIVINGSTONE STREET UNTIL APPROACHING THE LIVINGSTONE / HAWKINS STREET INTERSECTION AND TURN RIGHT INTO HAWKINS STREET LEADING TO N2. AT N2, TURN TO THE LEFT (WEST) PROCEED UNTIL TURNING RIGHT TO R56. PROCEED ALONG R56 AND PASS UMZIMKULU, IXOPO, RICHMOND, AND AT PIETERMARITZBURG EITHER TURN LEFT INTO COLLEGE ROAD OR TURN LEFT INTO COMMERCIAL ROAD UNTIL JOINING LONGMARKET STREET INTO APPROVED TAXI RANK IN PIETERMARITZBURG. OFFLOAD, LOAD AND RETURN ALONG THE FORWARD ROUTE IN REVERSE. ONLY DROP OFF AT MZIMKHULU, IXOPO AND RICHMOND.

12.26 22026D7204W610052027 - HARDING TO WELKOM

FROM APPROVED TAXI RANK IN HARDING PROCEED ALONG HAWKINS STREET INTO N2, JOIN R56, PASS UMZIMKHULU, RICHMOND, THORNVILLE, AND JOIN ALEXANDRA ROAD INTO COMMERCIAL STREET IN PIETERMARITZBURG, JOIN N3 AND PASS HOWICK, MOOI RIVER, HARRISMITH, JOIN N5 AND PASS BETHLEHEM, SENEKAL, WINBURG, JOIN R73 TO VIRGINIA INTO WELKOM TAXI RANK. OFFLOAD, LOAD AND RETURN ALONG THE FORWARD ROUTE IN REVERSE.

|      | transport<br>Department:<br>Transport<br>Province of KwaZ   |            | <b>GAZETTE</b><br>LGKZNG48-2023-MAR<br>REGION: ALL            |
|------|---|------------|---|
| 1)   | Application Number: APP0151186  | 2)         | Gazette Number: LGKZNG48-2023-MAR                             |
| 3)   | Applicant: JJ MBATHA<br>ID NO. 6504095359084<br>Association: NOT AVAILABLE  | 4)         | Applicant Address:<br>P. O BOX 214<br>PAULPIETERSBURG<br>3180 |
| 5)   | Existing Licence Holder: NOT APPLICA<br>ID NO. NOT APPLICABLE   | ABLE 6)    | Existing Licence Holder Address:<br>NOT APPLICABLE            |
| 7)   | Type of application: NEW OPERATING  | LICENCE 8) | Operating Licence Number: NOTAVAILABLE                        |
| 9)   | Vehicle Type: MINIBUS   | 10)        | 1 X 15 (SEATED) + 0 (STANDING)                                |
| 11)  | Region: UTHUKELA  |            |   |
| 12.1 | KZPRERC2903409 - SCHOLARS AND THEIR PERSONAL EFFECTS:<br>STAND NO.D1202, BILANYONIL AREA, EDUMBE TO BILANYONI PRIMARY SCHOOL<br>STARTING POINT: MBATHA HOME STAND NO.D1202, BILANYONIL AREA, EDUMBE, LEAVING WITH TWO CHILDREN, THEN PICK UP TWO CHILDREN<br>FROM BUTHELEZI HOME, TURN LEFT AND TAKE THE ROAD TO HLUNGWANA EDUMBE, PROCEED TO PICK UP TWO CHILDREN FROM NTOMBELA<br>HOME, AND THEN PROCEED TO KHUMALO HOME AND PICK UP TREE CHILDREN, TURN LEFT ON THE TAR ROAD AND PROCEED TO PICK UP ONE<br>CHILD FROM MBATHA HOME, PROCEED TO MAKHOBA HOME AND PICK UP FOUR CHILDREN AND THEN TURN RIGHT AND PROCEED TO PICK UP ONE<br>CHILD FROM MALINGA HOME THEN TURN RIGHT ONTO THE MAIN ROAD AND PROCEED TO DOFF ALL CHILDREN AT BILANYONI PRIMARY<br>SCHOOL.<br>IN THE AFTERNOON USE THE SAME ROUTE TO PICK UP AND DROP OFF THE CHILDREN AT THEIR HOMES. |            |   |

|      | transport           Department:           Transport           Province of KwaZulu-Natal   |     | GAZETTE<br>LGKZNG48-2023-MAR<br>REGION: ALL                   |  |
|------|---|-----|---|--|
| 1)   | Application Number: APP0151188  | 2)  | Gazette Number: LGKZNG48-2023-MAR                             |  |
| 3)   | Applicant: JJ MBATHA<br>ID NO. 6504095359084<br>Association: NOT AVAILABLE  | 4)  | Applicant Address:<br>P. O BOX 214<br>PAULPIETERSBURH<br>3180 |  |
| 5)   | Existing Licence Holder: NOT APPLICABLE<br>ID NO. NOT APPLICABLE  | 6)  | Existing Licence Holder Address:<br>NOT APPLICABLE            |  |
| 7)   | Type of application: NEW OPERATING LICENCE  | 8)  | Operating Licence Number: NOTAVAILABLE                        |  |
| 9)   | Vehicle Type: MIDIBUS   | 10) | 1 X 22 (SEATED) + 0 (STANDING)                                |  |
| 11)  | Region: UTHUKELA  |     |   |  |
| 12.1 | 2.1 KZPRERC2903360 - SCHOLARS AND THEIR PERSONAL EFFECTS:<br>STAND NO.D1202, BILANYONIL AREA, EDUMBE TO KANYEKANYE HIGH SCHOOL<br>STARTING POINT: MBATHA HOME STAND NO.D1202, BILANYONIL AREA, EDUMBE, LEAVING WITH TWO CHILDREN, THEN PICK UP SIX FROM KUNENE<br>CHILDREN HOME, TURN LEFT AND PROCEED TO PICK UP TWO CHILDREN FROM NTULI HOME AND THEN PROCEED TO ZULU HOME AND PICK UP<br>THREE CHILDREN, TURN LEFT ON THE TAR ROAD AND PROCEED TO PICK UP TWO CHILDREN FROM HLATSHWAYO HOME, PROCEED TO MAKHOBA<br>HOME AND PICK UP FOUR CHILDREN AND THEN TURN RIGHT AND PROCEED TO PICK UP TWO CHILDREN FROM HLATSHWAYO HOME, THEN TURN RIGHT<br>ONTO THE MAIN ROAD AND PROCEED TO DROP OFF TWELVE CHILDREN AT BILANYONI PRIMARY SCHOOL, THEN PROCEED TO DROP OFF TEN<br>CHILDREN AT KANYEKANYE HIGH SCHOOL.<br>IN THE AFTERNOON USE THE SAME ROUTE TO PICK UP AND DROP OFF THE CHILDREN AT THEIR HOMES. |     |   |  |

|      |  | <b>transport</b> Department: Transport Province of KwaZulu-Natal |                                   | <b>GAZETTE</b><br>LGKZNG48-2023-MAR<br>REGION: ALL  |
|------|--|--|-----------------------------------|---|
| 1)   | Application Nun  | nber: APP0151223   | 2)                                | Gazette Number: LGKZNG48-2023-MAR   |
| 3)   | Applicant: TU TI<br>ID NO. 64062356<br>Association: OS   |  | 4)                                | Applicant Address:<br>P O BOX 16331<br>ARBORPARK<br>NEWCASTLE<br>KWAZULU-NATAL  |
|      |  |  |                                   | 2940  |
| 5)   | Existing Licence<br>ID NO. NOT APP   | e Holder: NOT APPLICABLE<br>PLICABLE                             | 6)                                | Existing Licence Holder Address:<br>NOT APPLICABLE  |
| 7)   | Type of applicat   | ion: NEW OPERATING LICENCE                                       | 8)                                | Operating Licence Number: NOTAVAILABLE  |
| 9)   | Vehicle Type: MINIBUS  |  | 10)                               | 1 X 15 (SEATED) + 0 (STANDING)  |
| 11)  | Region: AMAJU  | BA   |                                   |   |
| 12.1 | FROM KHUZANI<br>STREET, TURN   |  | IT INTO OSIZ 8 S<br>URN LEFT INTO | STREET, TURN LEFT INTO OSIZ5 STREET, TURN RIGHT INTO OSIZ 2<br>N11 ROAD, TURN RIGHT INTO ALLEN STREET, TURN LEFT INTO |
| 12.2 | 2100F62100F500   | 047392 - OSIZWENI POST OFFICE TO NEWCASTLE (T                    | ERMINUS STRE                      | ET TAXI RANK)   |
|      | FROM OSIZWENI POST OFFICE OSIZ3 STREET, TURN RIGHT INTO OSIZ 2 STREET, TURN RIGHT INTO OB 2 STREET, TURN LEFT OSIZ 1 STREET, TURN<br>LEFT INTO MR483, TURN LEFT INTO N11 ROAD, RIGHT INTO ALLEN STREET, LEFT INTO KIRKLAND STREET, TURN RIGHT INTO VOORTREKKER STREET<br>TO TERMINUS STREET TAXI RANK NEWCASTLE AND RETURN                           |  |                                   |   |
| 12.3 | 2100F62100F500   | 047414 - DICKS FARM (MR483) TO NEWCASTLE (TER                    | MINUS STREET                      | TAXI RANK)  |
|      | FROM DICKS FARM IN OSIZWENI ALONG MR483, TURN RIGHT INTO ALBERT WESSELS STREET, TURN RIGHT INTO HARDWICK STREET, TURN LEFT<br>INTO HARDING STREET, RIGHT INTO ALLEN STREET, LEFT INTO KIRKLAND STREET, RIGHT INTO VOORTREKKER STREET, RIGHT INTO TERMINUS<br>STREET TAXI RANK NEWCASTLE AND RETURN   |  |                                   |   |
| 12.4 | 2202BS2100F500   | 0047413 - OSIZWENI POST OFFICE TO NEWCASTLE (1                   | FERMINUS STRE                     | EET TAXI RANK)  |
|      | FROM OSIZWENI POST OFFICE ALONG OSIZ3 STREET, TURN LEFT INTO OB77 STREET, TURN RIGHT INTO OB2 STREET, TURN LEFT INTO OSIZ1<br>STREET, TURN LEFT INTO OSIZ1 STREET, TURN LEFT INTO MR483, LEFT INTO N11, TURN RIGHT INTO ALLEN STREET, LEFT INTO KIRKLAND STREET,<br>RIGHT INTO VOORTREKKER STREET TO TERMINUS STREET TAXI RANK NEWCASTLE AND RETURN. |  |                                   |   |

|          |  | <b>transport</b> Department: Transport Province of KwaZulu-Natal  |  | GAZETTE<br>LGKZNG48-2023-MAR<br>REGION: ALL  |
|----------|--|---|--|--|
|          |  |   |  |  |
| 1)<br>3) | Applicant: BC N<br>ID NO. 86022756   |   | 2)<br>4)   | Gazette Number: LGKZNG48-2023-MAR<br>Applicant Address:<br>LOT 440 RAY NKONYENI ROAD<br>GAMALAKHE LOCATION<br>WARD 05<br>4240  |
| 5)       | Existing Licenc<br>ID NO. NOT APP  | e <b>Holder</b> : NOT APPLICABLE<br><sup>•</sup> LICABLE  | 6)   | Existing Licence Holder Address:<br>NOT APPLICABLE   |
| 7)       | Type of applicat   | tion: NEW OPERATING LICENCE   | 8)   | Operating Licence Number: NOTAVAILABLE   |
| 9)       | Vehicle Type: N  | INIBUS  | ,<br>10)   | 1 X 15 (SEATED) + 0 (STANDING)   |
| 11)      | Region: UGU-O  | GWINI   | -  |  |
| 12.1     | 2206EX22067A0  | 0055114 - GAMALAKHE TO PORT SHEPSTONE VIA SHELL   | Y BEACH R  | OUTE DESRIPTION:   |
|          | PROCEED TO R<br>SHEPSTONE ST<br>LEFT ONTO MB/<br>ROAD,TURN RIC   | 620, TURN RIGHT ONTO R012, TURN LEFT ONTO BAZLEY<br>REET AND BACK, TURN LEFT ONTO RYDER STREET, TU<br>NIGO VALLEY AND BACK, TURN LEFT ONTO ALBERVILLI<br>CHT ONTO N2 AND BACK TO R102, TURN LEFT ONTO MA<br>RAIGHT TO AIKEN STREET, TURN RIGHT ONTO R102/ N2,   | Y STREET, T<br>IRN LEFT ON<br>E ROAD, TUI<br>IN HARDING  | USING KNOX GORE ROAD, TURN LEFT ONTO MARINE DRIVE,<br>URN RIGHT ONTO REYNOLD STREET, TURN LEFT ONTO DENNIS<br>NTO BAZLEY STREET, TURN LEFT ONTO REYNOLD STREET, TURN<br>RN LEFT ONTO UMZIMKHULU SUGAR MILL ROAD (OLD DURBAN<br>5 THROUGH ESCOMBE STREET, TURN RIGHT ONTO REYNOLD<br>ONTO R620 BACK TO GAMALAKHE USING THE ROUTE MENTIONED  |
|          | PASSENGERS II<br>DRIVE IN NASH<br>SHEPSTONE PR<br>SCHOOL, PORT<br>SHEPSTONE PR   | N THE FOLLOWING AREA:- ST MICHAELS, SURF BAY, MY<br>SERVICE STATION, ESAVIDI TECHNICAL COLLEGE, ZEBI<br>OVINCIAL HOSPITAL, PORT SHEPSTONE POST OFFICE<br>SHEPSTONE JUNIOR PRIMARY, PORT SHEPSTONE SEN<br>IMARY, PORT SHEPSTONE SECONDARY SCHOOL, JAI H  | OLA, BEAXH<br>RA-MBANGO<br>SHOPRITE O<br>IIOR PRIMAR<br>IINDU PRIMA  | KWAXABA AND THEMBELIHLE PICKING AND DROPPING OFF<br>H TERMINUS, DAWN VIEW, OLD MAC DONALD, SHELLY BEACH,<br>O VALLEY, OGWINI REGIONAL OFFICE,PICKS PAY, PORT<br>CHECKERS, O.K. FURNITURE STORE, PORT SHEPSTONE HIGH<br>RY, SUID-NATAL HOERSKOOL, SUID-NATAL PRIMERE SKOOL, PORT<br>RRY, R.A. ENGAR PRIMARY, MARBURG PRIMARY, MERLEWOOD<br>IARY AND MERLEWOOD PRE-PRIMARY SCHOOL. DECISION: |
| 12.2     | 2206EX22067A0  | 0056412 - GAMALAKHE TO PORT SHEPSTONE ROUTE DE  | SCRIPTION  | k:   |
|          | FROM GAMALAKHE TOWNSHIP, TURN LEFT ONTO IZOTSHA/ OLD MAIN BUSHVALE ROAD, TURN RIGHT ONTO R102, TURN LEFT ONTO MAIN HARDING<br>ROAD TO ESCOMBE STREET, TURN RIGHT ONTO AIKEN STREET, TURN LEFT ONTO REYNOLD STREET, TURN LEFT ONTO BAZLEY STREET, TURN<br>RIGHT ONTO N2/R102, TURN LEFT ONTO R620, TURN LEFT ONTO MARINE DRIVE, TURN LEFT TO MARGATE TOWN, TURN RIGHT ONTO BAZLEY STREET, TURN<br>ROAD, PROCEED ONTO WARTSKI DRIVE, PROCEED TO ROOSEVELDT ROAD, TURN LEFT ONTO TEDDER ROAD, AND TURN LIGHT ONTO BOBBY<br>LOCK ROAD, TURN ONTO LOUIS BOTH AVENUE, TURN LEFT ONTO LINKS ROAD, TURN LEFT TO TEDDER ROAD, AND TURN LEFT ONTO BOBBY<br>LOCK ROAD, TURN ONTO LOUIS BOTH AVENUE, TURN RIGHT TONTO LINKS ROAD, TURN LEFT TO TEDDER ROAD, AND TURN RIGHT ONTO<br>BUSHVALE ROAD OR FROM BOBBY LOCK ROAD TURN RIGHT TO TO LINKS ROAD, TURN LEFT TO TEDDER ROAD, PROCEED TO ALEXANDER ROAD, TUR<br>LEFT ONTO BUSHVALE ROAD TO GAMALAKHE OR BACK TO PORT SHEPSTONE. STOPPING POINTS: PICK UP AND DROP OF PASSENGERS FROM THI<br>FOLLOWING AREAS:- GAMALAKHE TOWNSHIP, INKULU, QINABOUT, ESIGEDLENI, KWAXABA, EMOOLOMBENI, MARBURG, PORT SHEPSTONE TOWN,<br>ZEBRA / MBANGO VALLEY, OGWINI REGIONAL OFFICE, NASH SERVICE STATION, PORT SHEPSTONE / ESAVIDI TECHNICAL COLLEGE, PORT<br>SHEPSTONE HOSPITAL, PICK 'N PAY, PORT SHEPSTONE FOST OFFICE, O.K. FURNITURE, SHOPRITE CHECKERS, OLD MAC DONALD, DAWN VIEW,<br>BEACH TERMINUS, MYOLA, SURF BAY, ST MICHAEL'S SHELLY BEACH, ESKOM, IVUNGU, IKOMITI EZINYONINI, MANBAB FEDERATED TIMBERS, BP<br>GARRAGE, ENGINE GARAGGE, SPAR SUPERMARKET, MANBAB, AKKONGWENI, MARGATE TOWN, CHECKERS, SHOPTITE TOWN, CHECKERS, SHOPTITE TOWN, CHECKERS, SHOPTITE TOMS, CHECKERS, SHOPTITE TOMS, CHECKERS, MARGATE POLICE STATION, PICK 'N PAY, VILLAGE OF HAPPINESS, MARGATE SPORTS SCHOOL, MARGATE PROVINCIAL<br>HOSPITAL, MARGATE PRE-PRIMARKET, MANBAB, ENKONGWENI, MARGATE ANDR, KWAGXAGAK, EZINSIMBINI/ LUSTRE<br>PLATING, KWAMALALANDELA, MARGATE ERTENSION 382. |   |  |  |
| 12.3     | 2206EX22067A0  | 0056413 - GAMALAKHE TO PORT SHEPSTONE VIA IZOTS   | HA   |  |
|          | FROM GAMALAKHE TOWNSHIP PROCEED TO LAMALIA, TURN LEFT ONTO IZOTSHA/ BUSHVALE ROAD, PROCEED TO MARBURG, TURN LEFT ONTO<br>HARDING ROAD/ N2 AND BACK, TURN LEFT ONTO UMZIMKHULU SUGAR MILL ROAD, TURN RIGHT ONTO ALBERSVILLE ROAD, TURN RIGHT ONTO<br>MBANGO VALLEY ROAD AND BACK, TURN RIGHT ONTO ALBERSVILLE ROAD, PROCEED ONTO REYNOLD STREET, TURN RIGHT ONTO DENNIS PORT<br>SHEPSTONE STREET, PROCEED TO MARINE DRIVE AND BACK, TURN RIGHT ONTO REYNOLD STREET, TURN LEFT ONTO BAZLEY STREET, TURN LEFT<br>ONTO R102, TURN LEFT ONTO R102, TURN LEFT ONTO ALBERSVILLE ROAD, PROCEED ONTO REYNOLD STREET AND BACK TO GAMALAKHE.<br>STOPPING POINTS: GAMALAKHE - MARGATE TAXI OWNERS ASSOCIATION'S TAXIS TRANSPORT PASSENGERS FROM GAMALAKHE TOWNSHIP,<br>IMKULU, QINABOUT, ESIGEDLENI, EMQOLOMBENIAND THEMBALIHLE FULL OF PASSENGERS PICKING AND DROPPING OP PASSENGERS IN THE<br>FOLLOWING AREA- IZOTSHA, EMNQAMULEZWENI, SKOGHEIM, MARBURG BATES AND PORT SHEPSTONE TOWN, PICK AND DOP OF LEARNERS AT<br>MARBURG SECONDARY, MELERWOOD PRIMARY, MERLEWOOD PRIMARY, MERLEWOOD PRE-PRIMARY. MARBURG PRIMARY, RA ENGAR<br>PRIMARY, PORT SHEPSTONE PRIMARY, JAI HINDU PRIMARY, PORT SHEPSTONE SCONDARY, PORT SHEPSTONE JUNIOR AND SENIOR PRIMARY, SAL BRGAR<br>PRIMARY, PORT SHEPSTONE PRIMARY, JAI HINDU PRIMARY, PORT SHEPSTONE SECONDARY, PORT SHEPSTONE JUNIOR AND SENIOR PRIMARY,<br>SUID-NATAL HOERSKOOL, PORT SHEPSTONE PROVINCIAL HOSPITAL, PORT SHEPSTONE SHOPSCINE, JUNIOR AND SENIOR PRIMARY,<br>SUID-NATAL HORSKOOL, PORT SHEPSTONE PROVINCIAL HOSPITAL, PORT SHEPSTONE HIGH SCHOOL, PICK 'N PAY, PORT SHEPSTONE POST<br>OFFICE, O.K. FURNITURE, SHOPRITE CHECKERS AND BACK TO GAMALAKHE TOWNSHIP   |   |  |  |
| 12.4     | 2206EX22067A0  | 0056418 - GAMALAKHE VIA MARGATE TO PORT SHEPST  | ONE ROUTE  | DESCRIPTION  |
|          | MARGATE USIN<br>ALEXANDER RC<br>ROAD, PROCEE<br>LEFT ONTO BAZ<br>STREET. AND B<br>STREET. TURN<br>ROAD, TURN RI<br>THE SAME ROU<br>PASSENGERS F<br>CHECKERS, MA<br>MARGATE AIRP<br>EZINYOWINI, KC<br>SERVICE STATI<br>N'PAY, PORT SF<br>SENIOR PRIMAF<br>JAIHINDU, MARI  | G MARINE DRIVE, TURN RIGHT ONTO ERAMUS ROAD, P<br>(AD, TURN RIGHT ONTO TEDDER STREET, PROCEED TO<br>D TO ROOSEVELDT STREET, WARSTKI DRIVE, TURN LEI<br>LEY STREET, TURN RIGHT ONTO CONNER STREET, TUR<br>ACK TO RYDER STREET, TURN RIGHT ONTO ESCOMBE<br>LEFT ONTO MBANUO VALLEY ROAD AND BACK, TURN LI<br>GHT ONTO NBANUO VALLEY ROAD AND BACK, TURN LI<br>GHT ONTO NZ AND BACK. TURN LEFT ONTO MAIN HARD<br>TE AS MENTIONED ABOVE. STOPPING POINTS: OUR TAX<br>ROM THE FOLLOWING AREAS: CHECKERS, PRIDE AND<br>RGATE SPORTS SCHOOL, MARGATE PRE - PRIMARY, VI<br>ORT, EZIMSIMBINI, /LUSTRE PLATINU, KWAMALANDELA,<br>MITI, ST MICHAEL'S, SURF BAY, ESKOM, SHELLY BEAC<br>ON, PORT SHEPSTONE/ESYIDI TECHNICAL COLLEGE, DI<br>LEPSTONE HIGH SCHOOL, PORT SHEPSTONE PROVINCI<br>Y, SUID NATAL HOER SKOOL, PORT SHEPSTONE SENCI | ROCEED TC<br>FT ONTO RE<br>RN LEFT ON<br>STREET, TU<br>EFT ONTO A<br>ING ROAD, I<br>KIS FROM O<br>PRIDE, MAR<br>LLAGE OF H<br>KWAGXAG)<br>J, MYOLA, B<br>JUWINI REGIONAL<br>AL HOSPITA<br>JOR PRIMARY<br>PRE/PRIMA | EACH TERMINUS, DRIVE INN, DAWN VIEWOLD MAC DONALD, NASH<br>ONAL OFFICE, OSLO BEACH, /ZEBRA/ UMBAUGO VALLEY, PICK<br>AL, PORT SHEPSTONE JUNIOR PRIMARY, PORT SHEPSTONE<br>/, PORT SHEPSTONE PRIMARY, PORT SHEPSTONE SECONDARY,<br>ARY, MERLEWOOD SECONDARY, MARBURG SECONDARY, AND  |

|      |  | transport  |   | GAZETTE  |
|------|--|--|---|--|
| 22   |  | Department:  |   | LGKZNG48-2023-MAR  |
|      | State of the second sec | Transport<br>Province of KwaZulu-Natal   |   | REGION: ALL  |
| 12.5 |  | 0055111 - GAMALAKHE TO MARGATE.  |   | 1  |
| 12.5 |  |  | LE ROAD, TURN LEFT INTO BOBBY LOCK, TUP   | RN RIGHT INTO TEDDER ROAD AND BACK,  |
|      | PASS SEASLOP<br>MARINE DRIVE,<br>SHEPSTONE ST<br>ONTO MBANGO   | ES, PROCEED TO WARTSKI DRIVE, THROU<br>TURN RIGHT ONTO R102, TURN LEFT ONTO<br>REET AND BACK, TURN LEFT ONTO RYDER<br>VALLEY ROAD AND BACK TO ALBERSVILLE  | GH ERASMUS ROAD, TURN RIGHT ONTO MARI<br>DEAZLEY STREET, TURN LEFT ONTO REYNOL<br>STREET, TURN RIGHT ONTO ESCOMBE STRE  | D STREET, TURN LEFT ONTO DENNIS<br>ET, TURN LEFT ONTO REYNOLD, TURN LEFT<br>AR MILL ROAD PROCEED TO MARBURG, TURN  |
|      | STOPPING POIN  | ITS.   |   |  |
|      | UP AND DROPPI<br>HOSPITAL MAR(<br>STATION, VILLA:<br>EZINYONINI, IVL<br>SERVICE STATIO<br>PAY, PORT SHE<br>SHEPSTONE HI<br>SHEPSTONE PR  | ING OFF PASSENGERS IN THE FOLLOWING<br>SATE SPORT SCHOOL, MARGATE PRE-PRIN<br>GE OF HAPPINESS, CHECKERS, PICK N PA'<br>INIGU, IKOMITI ST MICHAEL'S SURF BAY, SF<br>DN, PORT SHEPSTONE / ESAVIDI TECHNIC/<br>PSTONE PROVINCIAL HOSPITAL, PORT SHI<br>SH SCHOOL, PORT SHEPSTONE JUNIOR PF<br>IMARY SCHOOL, PORT SHEPSTONE SECOI<br>OL, R A ENGAR PRIMARY SCHOOL, MERLE'  | AREA: MARGATE EXTENSION 3&7, EZINSIMBI.<br>MARY SCHOOL, MARGATE PRIMARY SCHOOL,<br>Y, SHOPRITE CHECKERS, KWAMALANDELA, K<br>ELLY BEACH, MYOLA BEACH TERMINUS, OLD<br>L COLLEGE, OGWINI REGIONAL OFFICE, OSL:<br>PSTONE POST OFFICE, SHOPRITE CHECKER<br>IMARY SCHOOL, PORT SHEPSTONE SENIOR I   | SOUTH COAST ACADEMY, MARGATE POLICE<br>WAGXAGXA, ENKONGWENI, MANABA,<br>MAC DONALD, DRIVE-IN, DAWN VIEW, NASH<br>O BEACH, ZEBRA/MBANGO VALLEY, PICK 'N<br>S IN PORT SHEPSTONE TOWN, PORT<br>PRIMARY, SUID-NATAL HOERSKOOL, PORT<br>MARBURG SECONDARY SCHOOL, MARBURG   |
| 12.6 | 2206EX2206EZ0  | 0056417 - GAMALAKHE VIA MARGATE VIA IN   | UNGU/ST MICHAEL/SHELLY BEACH/IZOTSHA  | ROUTE DESCRIPTION:   |
|      | ESKOM, SHELLY<br>TO WARSTKI DR<br>LOCK AND BACH<br>ASSOCIATION'S<br>QIMAABOUT, ES<br>HAPPINESS, MA   | ' BEACH AND BACK STILL USING MARINE D<br>INE ONTO ROOSEVELDT STREET PICKING<br>(, USING THE SAME ROUTE AS MENTIONEL<br>TAXIS PICK UP AND DROP OFF PASSENGE<br>IGEDLENI, KWAXABA, ST MICHAELS, SHELI<br>RGATE PRIVATE HOSPITAL, MARGATE SPC<br>U, LUSTRE PLATING OR VIA ZOTSHA USING  | D LAMALIA STRAIGHT TO ST MICHAEL'S, TURN<br>RIVE, TURN LEFT INTO MARGATE TOWN, TUR<br>UP AND DROPPING OF PASSENGERS, PROCE<br>- ABOVE BACK TO GAMALAKHE TOWNSHIP. IS<br>RS FROM GAMALAKHE TOWNSHIP, INKULU, T<br>Y BEACH, IVUNGU EZINYONINI, MANABA, ENH<br>IRT SCHOOL, MARGATE PRE-PRIMARY, MARG<br>BUSHYVALE ROAD ZOTSHA, TURN RIGHT ON   | ED ONTO TEDDER STREET, ACROSS BOBBY<br>TOPPING POINTS: MARGATE - GAMALKHE<br>HEMBALIHLE, EMQOLOMBENI, ENSAMUWINI,<br>KONGWENI, MARGATEIN TOWN, VILLAGE OF<br>ATE PRIMARY, SOUTH COAST ACADEMY,   |
| 12.7 | KZPRERC27249   | 3/1 - 1.4 GAMALAKHE TO MARGATE   |   |  |
|      | ALTERNATE RO   | UTE 2  |   |  |
|      | FORWARD JOUF   |  |   |  |
|      | ALONG D202, TI<br>5 / VIENNA DR, E<br>UVONGO — TUF<br>OFF EN ROUTE<br>SEASLOPES RD<br>TURN LEFT INT(<br>INTO AND ALON<br>COLLINGWOOD<br>RETIEF ST 67 —<br>MC CULLUM RD<br>AND ALONG MA<br>ALONG TEDDER<br>DROP OFF NEX?<br>PUBLIC LIBRAR'<br>NORTH DR —<br>UBLIC LIBRAR'<br>NORTH DR —<br>2 — 82 AND BAC<br>LEFT INTO AND<br>EMOYENI TAXI F  | JRN LEFT INTO AND ALONG HILLSIDE CRES<br>30ND AVE / TURN RIGHT INTO AND ALONG<br>NR RIGHT INTO AND ALONG WADEBRIDGE I<br>RETURN TO UVONGO DR TURN RIGHT INTO,<br>TURN LEFT INTO AND ALONG BAUHANIA /<br>A AND ALONG AZALEA ST 9, 93, TURN LEFT<br>G WINGATE AVE, TURN LEFT INTO AND ALONG<br>RAUL 29, TURN LEFT INTO AND ALONG RAUL<br>29, TURN LEFT INTO AND ALONG RAUL<br>29, TURN LEFT INTO AND ALONG RAU<br>UREEN ST, TURN LEFT INTO AND ALONG RAU<br>Y, TURN RIGHT INTO AND ALONG NORTH D<br>CK UP AND DROP OFF NEXT TO VILLAGE C<br>K, TURN LEFT INTO AND ALONG NORTH D<br>CK UP AND DROP OFF NEXT TO VILLAGE C<br>K, TURN LEFT INTO AND ALONG NORTH D<br>CALONG WARTSKI DR— PICK UP AND DROP<br>RANK. | C., NOLANGENI RD 5 — 84, FAIRWAY 1 — 17 TI<br>MARINE DR, TURN RIGHT INTO AND ALONG O<br>RD, TURN LEFT INTO AND ALONG PONEER RL<br>J AND ALONG R620 PICK UP AND DROP OFF A<br>VIC 45, TURN RIGHT ONTO FIR AVE 10, TURN I<br>INTO AND ALONG FLAMBOYANT AVE — PICK<br>DNG ALEXANDER AVE PICK UP AND DROP OFF<br>Y RD 36 —42 PICK UP AND DROP OFF EN ROU<br>ELDT ST, TURN LEFT INTO AND ALONG VAN N<br>VENSKI DR, TURN LEFT INTO AND ALONG LOC<br>NS MUTS AND BACK, PROCEED TO LOUIS BC<br>DROP OFF AT SEASLOPES TURN RIGHT INTO<br>EFT INTO AND ALONG MUNROE AVE 2 — 28 P<br>R 26, TURN LEFT INTO AND ALONG STURTGUE<br>F HAPPINESS — OR TURN RIGHT INTO AND A | STEN DR 28, 32 – PICK UP AND DROP OFF AT<br>0 /UVONGO DR / D687 — PICK UP AND DROP<br>LONG R620 — TURN RIGHT INTO AND ALONG<br>LEFT INTO AND ALONG BAUHANIA AVE 15,<br>UP AND DROP OFF EN ROUTE TURN LEFT<br>F EN ROUTE — PROCEED INTO AND ALONG<br>PITE — TURN RIGHT INTO AND ALONG PIET<br>IEEKERK ST, TURN RIGHT INTO AND ALONG ON<br>INARD ST / BERMAN RD, TURN RIGHT INTO<br>OTHA AVE 2 — 26, TURN LEFT INTO AND<br>ALONG WARTSKI DR— PICK UP AND<br>ICKUP AND DROP OFF NEXT OT MARGATE<br>ESSE DR, TURN LEFT INTO AND ALONG<br>LONG JENKINS, PROCEED TO CAMPBELL RD<br>IN RIGHT INTO AND ALONG VALLEY RD, TURN |
|      | RETURN ROUTE   |  |   |  |
| 12.8 |  | MALAKHE TOWNSHIP GENERALLY ALONG 7<br>33 - 1.5 GAMALAKHE TO SOUTH COAST MAI  |   |  |
|      | FORWARD ROU  |  |   |  |
|      | ROAD, AT THE T<br>ALONG P200, TU<br>PICK UP AND DF<br>TURN LEFT ONT  | RAFFIC CIRCLE, YIELD LEFT, PROCEED IN<br>IRN RIGHT INTO AND ALONG P55, PROCEE<br>ROP OFF NEXT TO SOUTH COAST TOYOTA<br>O SOUTH COAST MALL PICK UP AND DROF   | NTO AND ALONG RAY NKONYENI ROAD, PRO<br>TO AND ALONG D2125 WHICH BECOMES P482<br>D WITH P55, TURN RIGHT ONTO ROUND ABOU<br>— RETURN AND TURN LEFT ONTO ROUND —<br>9 OFF ZONE — PICK UP AND DROP OFF AT SO   | , PROCEED WITH P482, TURN LEFT INTO AND<br>IT, TURN LEFT TO SOUTH COAST TOYOTA —<br>ABOUT, TURN RIGHT INTO AND ALONG P55,  |
|      | RETURN JOURN   |  |   |  |
| 12.9 |  | MALAKHE TOWNSHIP GENERALLY ALONG<br>32 - 1.6 GAMALAKHE TO SHELLY BEACH   | HE FORWARD ROUTE IN REVERSE.  |  |
|      | FORWARD JOUR   |  |   |  |
|      | AT TRAFFIC, CIF  | RCLE YIELD LEFT, PROCEED TO D2125 WHI  | 'URN LEFT INTO AND ALONG RAY NKONYENI I<br>CH BECOMES P482, PROCEED WITH P482, CR<br>AEL'S — ON — SEA, ABRIE SPIES, ESKOM AND   | OSS P200 ONTO D202, TURN LEFT INTO AND   |
|      | RETURN JOURN   |  |   |  |
|      | RETURN TO GAI  | MALAKHE TOWNSHIP GENERALLY FOLLOW  | ING THE FORWARD ROUTE IN REVERSE.   |  |

|       |   | <b>transport</b><br>Department:<br>Transport<br><b>Province of KwaZulu-Natal</b>   | GAZETTE<br>LGKZNG48-2023-MAR<br>REGION: ALL   |  |
|-------|---|--|---|--|
| 12.10 | KZPRERC274063   | 31 - 1.7 GAMALAKHE TO EXT 3, 7 & 8   |   |  |
|       | FORWARD JOUF  | RNEY   |   |  |
|       | TRAFFIC CIRCLE<br>PROCEED WITH<br>LEFT INTO AND<br>AVE, TURN LEFT<br>FLAMBOYANT A   | ED TAXI RANK IN GAMALAKHE, TURN LEFT INTO AND ALONG RAY NKONYENI RO<br>E YIELD LEFT, PROCEED INTO AND ALONG D2125 WHICH BECOMES P482, PROCK<br>I P200, TURN LEFT INTO AND ALONG BOBBY LOCK, PROCEED TO SHEPSTONE AI<br>ALONG WARTSKI DR / ROOSEVELDT ST — PICK UP AND DROP OFF EN ROUTE —<br>T INTO AND ALONG ALEXANDER AVENUE, TURN RIGHT INTO AND ALONG WINGA<br>VE, ZAZLEA ST 9, 93, BAUHANIA AVE 15, TURN RIGHT INTO AND ALONG FIR AVE 1<br>T E AVE, PROCEED TO QUARRY RD — PICK UP AND DROP OFF EN ROUTE — TURI   | EED WITH P482, TURN RIGHT INTO AND ALONG P200,<br>VENUE - PICK UP AND DROP OFF EN ROUTE — TURN<br>- TURN RIGHT INTO AND ALONG TEDDER / JELLICOE<br>TE AVENUE, TURN RIGHT INTO AND ALONG<br>0, TURN RIGHT INTO AND ALONG BAUHANIA AVE 45,  |  |
|       | RETURN ROUTE  | E  |   |  |
|       | RETURN TO GAI   | MALAKHE TOWNSHIP GENERALLY ALONG THE FORWARD ROUTE IN REVERSE.   |   |  |
| 12.11 | KZPRERC274072   | 29 - CHARTER SERVICE   |   |  |
|       | FROM APPROVE  | ED TAXI RANK IN GAMALAKHE TOWNSHIP TO POINTS WITHIN THE PROVINCE OF  | KWAZULU — NATAL ONLY.   |  |
| 12.12 |   | SETTING DOWN OF PASSENGERS ALONG THE ROUTE.<br>78 - 1.1 GAMALAKHE TO MARGATE   |   |  |
| 12.12 |   |  |   |  |
|       | THE TRAFFIC CI<br>BUSHYVALE RD<br>ROUTE TURN LE<br>LEFT INTO AND<br>PROCEED WITH  | ED TAXI RANK IN GAMALAKHE TOWNSHIP, TURN LEFT INTO AND ALONG RAY NK<br>IRCLE YIELD LEFT, PROCEED INTO AND ALONG D2125 WHICH BECOMES P482, PI<br>, TURN LEFT INTO AND ALONG BOBBY LOCK, TURN RIGHT INTO AND ALONG TEL<br>EFT INTO AND ALONG LOUIS BOTHA AVE, TURN RIGHT INTO AND ALONG BOBBY<br>ALONG TEDDER AVE, TURN RIGHT INTO AND ALONG ROOSEVELDT ST, PASS SE<br>I WARTSKI DR PICK UP AND DROP OFF NEXT TO MARGATE HOSPITAL AND SHOD<br>DR ) PICK UP AND DROP OFF NEXT TO PICK N PAY TURN LEFT INTO MARGATE / [  | ROCEED WITH P482, TURN RIGHT INTO AND ALONG<br>DDER AVE AND BACK PICK UP AND DROP OFF EN<br>LOCK, TURN RIGHT INTO AND ALONG LINKS RD, TURN<br>ASLOPE PICK UP AND DROP OFF AT SEASLOPE<br>PRITE CHECKERS - TURN RIGHT INTO AND ALONG   |  |
|       | RETURN JOURN  | IEY  |   |  |
| 10.10 |   | MALAKHE TOWNSHIP GENERALLY ALONG THE FORWARD ROUTE IN REVERSE.   |   |  |
| 12.13 |   | 27 - 1.2 GAMALAKHE TO PORT SHEPSTONE / SHELLY BEACH  |   |  |
|       | FORWARD ROUTE<br>FROM GAMALAKHE TOWNSHIP, PROCEED STRAIGHT TO ST MICHAEL'S USING KNOX GORE RD, TURN LEFT INTO AND ALONG MARINE DR, PROCEED<br>WITH R620 PICK UP AND DROP OFF ALONG R620 TURN RIGHT INTO AND ALONG R102, TURN LEFT INTO AND ALONG BAZLEY ST PICK UP AND DROP<br>OFF NEXT TO PORT SHEPSTONE HIGH SCHOOL, PORT SHEPSTONE HOSPITAL, HIBISCUS HOSPITAL, TURN RIGHT INTO AND ALONG CONNOR ST,<br>TURN LEFT INTO AND ALONG REYNOLDT ST, TURN LEFT INTO AND ALONG DENNIS SHEPSTONE ST PICK UP AND DROP OFF NEXT TO PORT<br>SHEPSTONE JUNIOR / SENIOR PRIMARY, SUID NATAL HIGH SCHOOL RETURN AND TURN LEFT INTO AND ALONG RYDER ST PICK UP AND DROP OFF<br>NEXT TO SHOPRITE AND TOTAL GARAGE TURN LEFT INTO AND ALONG ESCOMBE ST / NELSON MANDELA DR, TURN RIGHT INTO PORT SHEPSTONE<br>TAXI RANK. |  |   |  |
|       | RETURN JOURN  | IEY  |   |  |
|       |   | MALAKHE TOWNSHIP GENERALLY ALONG THE FORWARD ROUTE IN REVERSE.   |   |  |
| 12.14 |   | 76 - 1.3 GAMALAKHE TO PORT SHEPSTONE   |   |  |
|       | FORWARD ROU   |  |   |  |
|       | EMQOLOMBENI,<br>INTO AND ALON<br>LEFT INTO AND  | ED TAXI RANK IN GAMALAKHE, TURN RIGHT INTO AND ALONG RAY NKONYENI RI<br>, NSANGWINI, MADLALA, OKHALWENI, THAFENI, QINABOUT, MSIKABA, RETURN A<br>IG L1025 AND BACK TO D916, AT THE TRAFFIC CIRCLE YIELD LEFT, PROCEED INT<br>ALONG P200 PICK UP AND DROP OFF EN ROUTE TURN RIGHT INTO AND ALONG<br>FT INTO PORT SHEPSTONE TAXI RANK.   | ND PROCEED INTO AND ALONG D916, TURN LEFT<br>TO AND ALONG D2125, WHICH BECOMES P482, TURN   |  |
|       | RETURN JOURN  | IEY  |   |  |
|       |   | MALAKHE TOWNSHIP GENERALLY ALONG THE FORWARD ROUTE IN REVERSE.   |   |  |
| 12.15 |   | 25 - 1.4 GAMALAKHE TO PORT SHEPSTONE   |   |  |
|       | FORWARD ROU   |  |   |  |
|       | PROCEED TO D2<br>ROUTE PROCEE<br>HLANGANANI PF<br>LEFT INTO AND<br>NEXT TO JAI HIN<br>BACK PICK UP A<br>AND ALONG DEP   | ED TAXI RANK IN GAMALAKHE, TURN LEFT INTO AND ALONG RAY NKONYENI RD<br>2125 WHCH BECOMES P482, PROCEED TO LAMALIA, TURN LEFT INTO AND ALON<br>ED WITH BUSHYVALE RD, TURN LEFT INTO AND ALONG N2 AND BACK PICK UP AT<br>RIMARY / MERLEWOOD PRE- PRIMARY, MARBURG SECONDARY, MARBURG PRIM<br>ALONG UMZIMKHULU SUGAR MILL RD (P464), TURN RIGHT INTO AND ALONG PEI<br>ND AND PORT SHEPSTONE SECONDARY PROCEED WITH ALBERSVILLE RD, TURT<br>AND DROP OFF NEXT TO PORT SHEPSTONE PRIMARY - TURN RIGHT INTO AND A<br>NNIS SHEPSTONE ST PICK UP AND DROP OFF NEXT TO PORT SHEPSTONE JAX<br>URN LEFT INTO AND ALONG RYDER ST, PROCEED INTO PORT SHEPSTONE TAXI | IG BUSHYVALE RD PICK UP AND DROP OFF EN<br>ND DROP OFF NEXT TO MERLEWOOD SECONDARY,<br>MARY, RA ENGAR PRIMARY, JAI HIND PRIMARY TURN<br>LICAN / ALBERSVILLE RD PICK UP AND DROP OFF<br>N RIGHT INTO AND ALONG MBANGO VALLEY RD AND<br>LONG MEMORIAL / REYNOLDT ST, TURN RIGHT INTO<br>LIOR / SENIOR PRIMARY, SUID - NATAL HIGH SCHOOL – |  |
|       | RETURN JOURN  | IEY  |   |  |
|       | RETURN TO GAI   | MALAKHE TOWNSHIP GENERALLY ALONG THE FORWARD ROUTE IN REVERSE.   |   |  |

|       | \ <b>@</b>  |  |   |
|-------|---|--|---|
|       |   | transport  | GAZETTE   |
|       |   | Department:  | LGKZNG48-2023-MAR   |
|       |   | Transport  | REGION: ALL   |
|       | SAME SAME   | Province of KwaZulu-Natal  | REGION. ALL   |
| 12.16 | KZPRERC2740974  | - 1, 5 GAMALAKHE TO MARGATE / IZOTSHA / IVUNGU /ST M   | IICHAELS / SHELLY BEACH   |
|       | FORWARD ROUTE   | Ξ  |   |
|       | NSANGWINI, QINA<br>AT MSIKABA, TUR<br>ONTO D21251 / P4<br>ALONG R620 / MAI<br>ALONG P196 PICK<br>SHELLY BEACH P<br>INTO AND ALONG<br>CHECKERS, MARK<br>TURN RIGHT ONT | BOUT, ESIGEDLENI, KWAXABA, KWAMADLALA USING D916<br>N RIGHT ONTO P55, TURN RIGHT ONTO R620, PROCEED T<br>82, TURN LEFT ONTO P200 PICK UP AND DROP OFF EN RC<br>RINE DR, OR ALTERNATIVELY FROM LZOTSHA PROCEED<br>U P AND DROP OFF EN ROUTE TURN RIGHT ONTO R102, T<br>ICK UP AND DROP OFF OPPOSITE ESKOM, SURF BAY, ST M<br>UPLANDS / ERASMUS RD PICK UP AND DROP OFF OPPOS<br>SATE PRIVATE HOSPITAL - PROCEED ONTO WARTSKI / LA   | 5) 0916 - PICK UP COMMUTERS AT LNKULU, GUGULETHU, EMOOLOMBENI,<br>RETURN AND TURN LEFT INTO AND ALONG L1025 PICK UP COMMUTERS<br>D MARGATE / EXT 3, 7 & 8 OR ALTERNATIVELY FROM D916 PROCEED<br>UTE TURN RIGHT ONTO R39 / P55 / LZOTSHA RD, TURN RIGHT INTO AND<br>VITH P200, TURN RIGHT INTO AND ALONG AZ, TURN LEFT INTO AND<br>JRN LEFT ONTO R620 – PICK UP AND DROP OFF EN ROUTE PROCEED TO<br>IICHAEL'S, LVUNGU, MANABA TURN LEFT ONTO MARINE DR, TURN RIGHT<br>TE OLD PRICE AND PRIDE, MARGATE POLICE STATION, PICK N PAY,<br>VENSKI DR - TURN LEFT ONTO ROOSEVELDT / TEDDER / JELLICOE AVE,<br>ONTO LOUIS BOTHA AVE, TURN RIGHT ONTO LAWENSKI / WARTSKI DR,  |
|       | RETURN JOURNE   | Y  |   |
|       | D2125 AND D916.   |  | DUTE IN REVERSE USING MAINLY R620, R102, P196, P200 AND P482 /  |
| 12.17 |   | - 1.1 GAMALAKHE TO PORT SHEPSTONE  |   |
|       | FORWARD JOURN   |  |   |
|       | TRAFFIC CIRCLE,<br>TURN RIGHT INTC<br>L 1025, RETURN A<br>UP AND DROP OF<br>SKOGHEIM — TUF<br>DROP OFF NEXT<br>TURN RIGHT INTC<br>WATTLE DR, TURI<br>ALONG DEEP VAL   | YIELD LEFT, PROCEED INTO AND ALONG D2125 OR ALTER<br>AND ALONG RAY NKONYENI ROAD, TURN RIGHT INTO AN<br>ND TURN LEFT INTO AND ALONG 02125, WHICH BECOMES<br>F NEXT TO IZOTSHA PRIMARY — PROCEED WITH P200 — I<br>RU LEFT INTO AND ALONG N2 — PICK UP AND DROP OFF N<br>TO HLANGANANI PRIMARY — RETURN TO N2 AND TURN LE<br>AND ALONG PINE ST — PICK UP AND ROP OFF NEXT TO<br>N LEFT INTO AND ALONG PALM DR, N2, PROCEED TO MAR<br>LEFT INTO AND ALONG PALM DR, N2, PROCEED TO MAR<br>E RD — PICK UP AND DROP OFF NEXT TO MARBURG SEC<br>ICK UP AND DROP OFF EN ROUTE — PROCEED WITH P19 | RAY NKONYENI ROAD (0916 PROCEED WITH RAY NKONYENI ROAD, AT<br>NATIVELY, FROM APPROVED TAXI RANK IN GAMALAKHE TOWNSHIP,<br>O ALONG 11025 — PICK UP AND DROP OFF EN ROUTE — PROCEED WITH<br>P482, PROCEED WITH P482, TURN LEFT INTO AND ALONG P200 — PICK<br>ICK UP AND DROP OFF ALONG P200 EG IZOTSHA, EMNOAMULEZWENI,<br>EXT TO MERLEWOOD SECONDARY — PROCEED WITH N2 — PICK UP AND<br>FT INTO AND ALONG PALM DR. TURN LEFT INTO AND ALONG WATTLE DR,<br>MERLEWOOD PRIMARY AND MERLEWOOD PRE-PRIMARY — RETURN TO<br>80RG — PICK UP AND DROP OFF EN ROUTE — TURN LEFT INTO AND<br>hDARY — RETURN AND TURN LEFT INTO AND ALONG N2, P196 (MAIN<br>6, TURN LEFT INTO AND ALONG SLIPWAY ST, TURN RIGHT INTO PORT |
|       | RETURN JOURNE   | Y  |   |
|       | RD TURN RIGHT II<br>OFF NEXT TO HLA<br>ALONG PINE ST—<br>ALONG WATTLE D<br>ALONG P200, TUR<br>LL 025 PICK UP AN<br>AND DROP OFF A                                     | NTO AND ALONG N2 — PICK UP AND DROP OFF NEXT TO N<br>INGANANI PRIMARY — RETURN INTO AND ALONG N2, TUR<br>PICK UP AND DROP OFF NEXT TO MERLEWOOD PRIMARY<br>R, PALM DR, N2, AT MARBURG TURN RIGHT INTO AND ALU<br>IN RIGHT INTO AND ALONG P482, PROCEED TO D2125 / RA<br>ND DROP OFF ALONG 1.41025 — RETURN AND TURN RIGHT  | LONG SLIPWAY ST, TURN RIGHT INTO AND ALONG P196 (MAIN HARDING<br>IERLEWOOD SECONDARY — PROCEED WITH N2 — PICK UP AND DROP<br>U LEFT INTO AND ALONG PALM DR, WATTLE OR, TURN RIGHT INTO AND<br>AND MERLEWOOD PRE — PRIMARY, RETURN AND TURN LEFT INTO AND<br>NG P200 — PICK UP AND DROP OFF ALONG P200 — PROCEED INTO AND<br>NKONYENI ROAD, TURN RIGHT INTO AND ALONG LL 025, PROCEED WITH<br>INTO AND ALONG D916, TURN LEFT INTO AND ALONG DL 089 — PICK UP<br>8 D916, TURN RIGHT INTO AND ALONG A2410, A2409, A2408, A2407   |
| 12.18 | KZPRERC2741366  | /1 - 1.1 GAMALAKHE TO PORT SHEPSTONE   |   |
|       | ALTERNATE ROUT  | TE 1   |   |
|       | CRESTON COLLECTURN RIGHT INTO<br>RETURN INTO AN<br>AND ALONG DENN<br>SHEPSTONE ST, T<br>LEFT INTO AND AN  | GE — PICK UP AND DROP OFF ALONG D440 — TURN LEFT<br>) AND ALONG RI 02, TURN LEFT INTO AND ALONG BAZLEY<br>D ALONG BAZLEY ST — TURN RIGHT INTO AND ALONG CO<br>VIS SHEPSTONE ST — PICK UP AND DROP OFF NEXT TO P<br>URN LEFT INTO AND ALONG VOORTREKKER ST — PICK U   | BOVE UP TO SKOGHEIM, TURN RIGHT INTO AND ALONG D440 TO<br>NTO AND ALONG MARINE DR PICK UP AND DROP OFF ALONG R620 —<br>5T - PICK UP AND DROP OFF NEXT TO PORT SHEPSTONE HOSPITAL —<br>NNOR ST, TURN LEFT INTO AND ALONG REYNOLDT ST, TURN LEFT INTO<br>DRT SHEPSTONE JUNIOR / SENIOR PRIMARY — PROCEED WITH DENNIS<br>P AND DROP NEXT TO SUID — NATAL HIGH SCHOOL —RETURN AND TURN<br>IG RYDER ST — PICK UP AND DROP OFF NEXT TO SHOPRITE AND TOTAL   |
|       | RETURN JOURNE   | Y  |   |
| 40.45 |   | ALAKHE TOWNSHIP GENERALLY ALONG THE FORWARD RO   | DUTE IN REVERSE.  |
| 12.19 |   | /2 - 1.1 GAMALAKHE TO PORT SHEPSTONE   |   |
|       | ALTERNATE ROUT  |  | BOVE UP TO MARBURG, PROCEED INTO AND ALONG P464, PROCEED TO   |
|       | WHITE CITY — PIO<br>EN ROUTE — RET<br>HIND AND PORT S<br>RIGHT INTO AND   | CK UP AND DROP OFF NEXT TO COVENANT CHURCH — PR<br>URN TO WHITE CITY, CROSS P464 AND JOIN PELICAN ST,  | BOVE OF TO MARBURG, PROCEED INTO AND ALONG P404, PROCEED TO<br>OCEED INTO AND ALONG STRELIZIARD ST — PICK UP AND DROP OFF<br>"URN RIGHT ONTO ALBERSVILLE RD — PICK UP AND DROP OFF NEXT JAI<br>RD, TURN LEFT INTO AND ALONG MEMORIAL / REYNOLDT ST, TURN  |
|       | OR  |  |   |
|       | ALTERNATIVELY   |  |   |
|       | PICK UP AND DRO   |  | 30VE UP TO SKOGHEIM, TURN LEFT INTO AND ALONG D247, DL 014 —<br>HT INTO AND ALONG N2 — PICK UP AND DROP OFF EN ROUTE — TURN<br>RN RIGHT INTO PORT SHEPSTONE TAXI RANK.  |
|       | RETURN JOURNE   | Y  |   |
|       | RETURN TO GAM   | ALAKHE TOWNSHIP GENERALLY ALONG THE FORWARD RO   | DUTE IN REVERSE.  |

|       |  | <b>transport</b> Department: Transport Province of KwaZulu-Natal  |   | GAZETTE<br>LGKZNG48-2023-MAR<br>REGION: ALL   |
|-------|--|---|---|---|
| 12.20 | KZPRERC27413   | 66/3 - 1.1 GAMALAKHE TO PORT SHEPS  | TONE  |   |
|       | ALTERNATE RO   | UTE 3   |   |   |
|       | TURN RIGHT IN<br>TO SOUTH COAS<br>LEFT INTO AND<br>TURN LEFT IN<br>NEXT TO RADIO   | TO AND ALONG P55, TURN RIGHT ONTO<br>ST TOYOTA — RETURN ONTO ROUND -<br>ALONG R620, TURN LEFT INTO AND AL<br>TO AND ALONG ENTERPROSE / LALA R<br>SUNNY SOUTH, UGU MUNICIPALITY DI<br>ELL DR, PROCEED INTO AND ALONG DI  | – ABOUT, TURN RIGHT INTO AND ALONG P55 –  | OAST TOYOTA — PICK UP AND DROP OFF NEXT<br>- PICK UP AND DROP OFF EN ROUTE — TURN<br>AND BACK — PICK UP AND DROP OFFEN ROUTE<br>ALA RD, ALESUND RD PICK UP AND DROP OFF<br>TITH NZ, TURN LEFT INTO AND ALONG QUARRY   |
|       | OR   |   |   |   |
|       | ALTERNATIVELY  | (   |   |   |
|       | OFF ALONG LL (<br>N2 — PICK UP A   | 25 — TURN RIGHT INTO AND ALONG P  | INTO AND ALONG MAIN HARDING RD — PICK U   | AND ALONG P200, TURN RIGHT INTO AND ALONG   |
|       | RETURN JOURN   | IEY   |   |   |
|       |  |   | TURN TO GAMALAKHE TOWNSHIP GENERALLY  | ALONG THE FORWARD ROUTE IN REVERSE.   |
| 12.21 |  | 66/4 - 1.1 GAMALAKHE TO PORT SHEPS  | TONE  |   |
|       | INTO AND ALON<br>AND DROP OFF<br>AND ALONG SE/<br>INTO AND ALON<br>NITO AND ALON<br>AND ALONG MK<br>INTO AND ALON<br>GIOZ, TURN RIG<br>PICK UP AND DF<br>PICK UP AND DF<br>PICK UP AND DF<br>RYDER ST INTO<br>RETURN JOURN | ED TAXI RANK IN GAMALAKHE, FOLLOW<br>G ROBIN RD / STRELITZIA RD / JACARA<br>ALONG R620 - TURN LEFT INTO AND AL<br>WARD LN 57, KING HARON RD 5, R620<br>G ABINGDON ST — PICK UP AND DROF<br>G OLD DURBAN RD OR MGAZI AVENUE<br>HUHLWA RD / MDONI RD, TURN RIGHT<br>G COMMERCIAL RD, PROCEED AND TU<br>HT INTO AND ALONG AIKEN ST — PICK<br>ROP OFF ALONG P464 — PROCEED WIT<br>ROP OFF ALONG P464 — PROCEED WIT<br>APORT SHEPSTONE TAXI RANK.<br>IEY | .ONG LENA RD / HARRISON DR, TURN LEFT INT<br>, R102 — PICK UP AND DROP OFF NEXT TO POR<br>OFF NEXT TO SPAR SUPERMARKET AND ALON<br>, PROCEED TO PARK RD OR TURN LEFT INTO A<br>INTO AND ALONG RETHMAN DR, R102 OR FROM<br>INTO AND ALONG RETHMAN DR, R102 OR FROM<br>UP AND DROP OFF ALONG AIKEN ST. TURN R<br>H P464, TURN LEFT ONTO PELICAN ST. TURN R  | T, TURN LEFT INTO AND ALONG R620 — PICK UP<br>O AND ALONG UMDONI RD 7, TURN RIGHT INTO<br>T SHEPSTONE COUNTRY CLUB — TURN LEFT<br>IG ABINGDON ST - RETURN AND TURN RIGHT<br>IND ALONG MICHWOOD RD, TURN RIGHT INTO<br>A RETHMAN DR. PROCEED AND TURN RIGHT<br>D DROP OFF ALONG R102 — PROCEED WITH<br>RIGHT INTO AND ALONG SHOOTER'S HILL —<br>RIGHT INTO AND ALONG ALBERSVILLE RD —<br>IGHT INTO AND ALONG NELSON MANDELA DR / |
| 12.22 |  | 66/5 - 1.1 GAMALAKHE TO PORT SHEPS  |   |   |
|       | ALTERNATE RO   | UTE 5   |   |   |
|       | PROCEED WITH<br>P196, TURN LEF<br>TURN LEFT INTO<br>ALONG CRESCE   | P55, TURN LEFT INTO AND ALONG R61<br>T INTO AND ALONG PROTEA ST, CROS<br>O AND ALONG OCEAN VIEW TO RA ENG<br>ENT ST, CROSS P464, TURN LEFT INTO A   | S P464, PROCEED INTO AND ALONG DAIRY ST,<br>AR PRIMARY — PICK UP AND DROP OFF EN RO<br>AND ALONG DEEP VALE RD / ANDREASON ST —  | O AND ALONG N2, TURN LEFT INTO AND ALONG<br>TURN RIGHT INTO AND ALONG FRIESLAND DR,<br>DUTE — RETURN AND TURN LEFT INTO AND   |
|       | RETURN JOURN   | IEY   |   |   |
|       | RETURN TO GAI  | MALAKHE TOWNSHIP GENERALLY ALO  | NG THE FORWARD ROUTE IN REVERSE.  |   |
| 12.23 | KZPRERC27424   | 93 - 1.4 GAMALAKHE TO MARGATE   |   |   |
|       | ALTERNATE RO   | UTE 1   |   |   |
|       | FORWARD JOUR   | RNEY  |   |   |
|       | TURN LEFT INTO<br>KWAMADLALA –<br>INTO AND ALON<br>ALONG R620, TU<br>TO PAVILLION A<br>FROM APPROVE<br>BUCKINGHAM R  | D AND ALONG D916 — PICK UP AND DR<br>– TURN RIGHT INTO AND ALONG A2407<br>G L1025 — PICK UP AND DROP OFF EN<br>JRN LEFT INTO AND ALONG MARINE DF<br>ND MARGATE POLICE STATION — TUR<br>ED TAXI RANK IN GAMALAKHE, FOLLOW<br>D, TURN LEFT INTO AND ALONG MITCH   | / ROUTE AS PER 1.4 ABOVE UP TO D916, TURN 1<br>OP OFF AT GUGULETHU, SANGWENI, OKHALWB<br>, A2408, A2409, A2410 AND A2413, RETURN AND<br>ROUTE PROCEED AND TURN RIGHT INTO AND<br>ROUTE PROCEED AND TURN RIGHT INTO AND<br>MUET INTO AND ALONG R820, TURN LEFT INTO<br>N LEFT INTO AND ALONG R820, TURN LEFT INTO<br>ROUTE AS PER 1.4 ABOVE UP TO P55 (SOUTH<br>LELL / GREY / QUEEN ST, TURN RIGHT INTO AND<br>— PICK UP AND DROP OFF ALONG R620 PROCE | ENI, ENSANGWINI, EMQOLOMBENI, AND<br>PROCEED INTO AND ALONG D916, TURN LEFT<br>ALONG P55, R620 PICK UP AND DROP OFF<br>ERASMUS ST— PICK UP AND DROP OFF NEXT<br>O EMOYENI TAXI RANK OR ALTERNATIVELY<br>COAST MALL ), TURN RIGHT INTO AND ALONG   |
|       | RETURN JOURN   | IEY   |   |   |
|       | RETURN TO GAI  | MALAKHE GENERALLY ALONG THE FOR   | RWARD ROUTE IN REVERSE.   |   |
|       |  |   |   |   |

|       |   | transport   | GAZETTE   |
|-------|---|---|---|
| 2     |   | Department:   |   |
|       |   | Transport   | REGION: ALL   |
|       | State   | Province of KwaZulu-Natal   | REGION. ALL   |
| 12.24 | KZPRERC27424  | 93/2 - 1.4 GAMALAKHE TO MARGATE   |   |
|       | ALTERNATE RO  | UTE 3   |   |
|       | FORWARD JOUI  | RNEY  |   |
|       | LEFT INTO AND<br>PICK UP AND DI<br>AND ALONG BO<br>LEFT INTO AND<br>SEASLOPE, MAI<br>AND ALONG HA<br>ALONG STEYNS<br>RIGHT INTO AND ALON<br>TURN LEFT INTO<br>29, RIDGE RD 9,   | ALONG WINGATE AVE, TURN RIGHT INTO AND ALONG<br>GOP OFF EN ROUTE — TURN LEFT INTO AND ALONG F<br>NZAIER ST 20, TURN RIGHT INTO AND ALONG FREDEF<br>ALONG LOUIS BOTHA 8 TO LEONARD RD 53, TURN LE<br>GGATE SPORTS SCHOOL - TURN LEFT INTO AND ALO<br>RCOURT ST, TURN LEFT INTO AND ALONG KRUGER R<br>RD, PROCEED TO MOURANTE RD, TURN RIGHT INTO<br>D ALONG WARTSKI / LAWENSKI DR 63, TURN RIGHT IN<br>G TURNBULL RD — PICK UP AND DROP OFF EN ROUT<br>O AND ALONG MARINE DR OR ALTERNATIVELY TURN I   | R ROUTE 1.4 ABOVE UP TO LAMALIA, TURN RIGHT INTO AND ALONG P200, TURN<br>ALEXANDER AVE, TURN RIGHT INTO AND ALONG JELLICOE / TEDDER AVE —<br>TETER RD, TURN RIGHT INTO AND ALONG CHRISTOPHER RD, TURN RIGHT INTO<br>NCK RD 79, 49, 26, TURN LEFT INTO AND ALONG VAN RIEBEECK ST 51, 94, TURN<br>FT INTO AND ALONG SHEPSTONE AVE — PICK UP AND DROP OFF NEXT TO<br>NG LAWENSKI DR, TURN RIGHT INTO AND ALONG O'RELLY RD, TURN LEFT INTO<br>D, TURN LEFT INTO AND ALONG BROWN'S RD, AND BACK TURN RIGHT INTO AND<br>ALONG HARCOURT ST, TURN RIGHT INTO AND ALONG O'RELLY RD, TURN<br>TO AND ALONG WINDSOR AVE 1 TO ELGIN PL. CARLISE CRESC, TURN RIGHT<br>E — CROSS R620 AND JOIN NATIONAL RD 197, 185 TO MARINE DR 197, 160,<br>LEFT INTO AND ALONG HOMESTEAD RD, TURN LEFT INTO AND ALONG ASTOR LN<br>IRN LEFT INTO AND ALONG RASMUS RD 5, 45, TURN LEFT INTO AND ALONG<br>NTO EMOYENI TAXI RANK.   |
|       | RETURN ROUTE  | 1   |   |
| 12.25 |   | MALAKHE GENERALLY ALONG THE FORWARD ROUTE<br>93/3 - 1.4 GAMALAKHE TO MARGATE  | IN REVERSE.   |
|       | ALTERNATE RO  | UTE 4   |   |
|       | FORWARD JOU   | RNEY  |   |
|       | INTO AND ALON<br>PROCEED WITH<br>LOCK, TURN LE<br>ONTO QUARRY<br>R620 — PICK UF<br>UPLANDS / ERA  | G P520, TURN RIGHT INTO AND ALONG D337, PROCEE<br>MZOBE RD, TURN LEFT INTO AND ALONG D337 / P520<br>FT ONTO LINKS RD / TEDDER AVE, PROCEED AND TUF<br>RD — PICK UP AND DROP OFF AT EXTENSION 8 — RE<br>AND DROP OFF ALONG R620 - TURN LEFT INTO AND   | R ROUTE 1.4 UP TO LAMALIA, TURN RIGHT INTO AND ALONG P200, TURN RIGHT<br>D TO MZOBE RD — PICK UP AND DROP OFF EN ROUTE — RETURN AND<br>, TURN RIGHT INTO AND ALONG P200, TURN LEFT INTO AND ALONG BOBBY<br>RN LEFT ONTO ALEXANDER AVE, TURN RIGHT ONTO WINGATE AVE, TURN LEFT<br>TURN AND TURN LEFT INTO AND ALONG SEASLOPE RD, TURN RIGHT ONTO<br>ALONG MARINE DR— PICK UP AND DROP OFF EN ROUTE — TURN RIGHT ONTO<br>ION AND MARGATE POLICE STATION — TURN LEFT INTO AND ALONG R620 —<br>DYENI TAXI RANK.   |
|       | RETURN JOURN  | IEY   |   |
|       |   | T 3 & 7, KWANOSITHA AND GAMALAKHE GENERALLY A   | LONG THE FORWARD ROUTE IN REVERSE.  |
| 12.26 |   | 93/4 - 1.4 GAMALAKHE TO MARGATE   |   |
|       | ALTERNATE RO  |   |   |
|       | FORWARD JOUI  |   |   |
|       | LUSTRE PLATIN<br>PIONEER RD, TU<br>CRANE RD, TUF<br>SETTLERS RD, I<br>TO CHIDDINGST   | G, EZINSIMBINI, AND CHRISTIAN COLLEGE TURN LEFT<br>JRN LEFT INTO AND ALONG JULIA RD, TURN RIGHT IN<br>IN LEFT INTO AND ALONG CAPTAIN DAVIES RD, TURN<br>RETURN TO CAPTAIN DAVIES RD, TURN RIGHT INTO A  | MALIA, TURN RIGHT ONTO AND ALONG P200, PICK UP AND DROP OFF NEXT TO<br>'INTO AND ALONG PIONEER RD / TOMLEY RD / KEMBLE RD, PROCEED TO<br>TO AND ALONG CHARLES ADAMS RD, TURN LEFT INTO AND ALONG JOHN<br>RIGHT INTO AND ALONG HALSTERD RD, TURN LEFT INTO AND ALONG<br>ND ALONG JOHN CAVE RD — PICK UP AND DROP OFF EN ROUTE — PROCEED<br>ND ALONG P35 - PICK UP AND DROP OFF EN ROUTE - PROCEED<br>AND ALONG P35 - PICK UP AND DROP OFF EN ROUTE - PROCEED<br>AND ALONG P35 - PICK UP AND DROP OFF EN ROUTE - PROCEED<br>AND ALONG P35 - PICK UP AND DROP OFF EN ROUTE - PROCEED AND TURN<br>ARINE DR. PROCEED TO MARGATE TAXI RANK.   |
|       | RETURN JOURN  | IEY   |   |
|       | RETURN TO GA  | MALAKHE GENERALLY ALONG THE FORWARD ROUTE   | IN REVERSE.   |
| 12.27 | KZPRERC27425  | 91 - 1.2 GAMALAKHE TO PORT SHEPSTONE  |   |
|       | FORWARD JOUI  | RNEY  |   |
|       | ROUTE PROCEL<br>AND ALONG QU<br>AND DROP OFF<br>FREEWAY AT M<br>TURN RIGHT IN<br>ALONG WINGAT<br>AND DROP OFF<br>MIDDLE SCHOO<br>WARTSKI DR —<br>OFF NEXT TO M<br>ROUTE — TURN<br>OFF NEXT TO S<br>— PROCEED WI<br>AND DROP OFF | ED TO MZOBE RD, TURN LEFT INTO AND ALONG D337,<br>ARRY RD (EXTENSION 8) — PICK UP AND DROP OFF I<br>EN ROUTE — RETURN AND PROCEED WITH QUARRY<br>ARBURG, TURN LEFT INTO AND ALONG AZ, P196 — PI<br>OF OPOT SHEPSTONE TAXI RANK OR ALTERNATIVELY<br>E AVENUE, TURN LEFT INTO AND ALONG ALEXANDER<br>EN ROUTE — TURN LEFT INTO AND ALONG ALEXANDER<br>EN ROUTE — TURN LEFT INTO AND ALONG ROSSEVE<br>L — TURN LEFT INTO AND ALONG ROSSEVE<br>PICK UP AND DROP OFF NEXT TO SEASIOPE, MARGA<br>ARGATE POLICE STATION AND PAVILLION – TURN LEI<br>RIGHT INTO AND ALONG R620 — PICK UP AND DROP<br>OUTH COAST TOYOTA — RETURN AND TURN RIGHT IN<br>TH P55, TURN LEFT INTO AND ALONG R620 — PICK UP<br>NEXT TO PICK N PAY — TURN LEFT INTO AND ALONG | ALONG RAY NKONYENI ROAD / S MAVUNDLA RD — PICK UP AND DROP OFF EN P520, P200, TURN RIGHT INTO AND ALONG WINGATE AVENUE, TURN LEFT INTO AND ALONG WINGATE AVENUE, TURN LEFT INTO AND ALONG SEASLOPE RD / WINGATE AVENUE / RG1, EXIT 2K UP AND DROP OFF ALONG P196 — TURN LEFT INTO AND ALONG SULPWAY ST, FOLLOW ROUTE AS PER 1.2 ABOVE UP TO QUARRY RD, TURN RIGHT INTO AND ALONG SEASLOPE RD / WINGATE AVENUE / RG1, EXIT 2K UP AND DROP OFF ALONG P196 — TURN LEFT INTO AND ALONG SULPWAY ST, FOLLOW ROUTE AS PER 1.2 ABOVE UP TO QUARRY RD, TURN RIGHT INTO AND ALONG JELLICOE / TEDDER AVENUE PICK UP INTO AND ALONG VIENTST / LAWENSKI DR, PROCEED WITH IDT ST / CHRISTOPHER ST / LIONEL ST — PICK UP AND DROP OFF NEXT TO IUE, TURN RIGHT INTO AND ALONG WARTSKI / LAWENSKI DR, PROCEED WITH TE HOSPITAL, CHECKERS — PROCEED TO ERASMUS ST — PICK UP AND DROP OFF EN OFF ALONG R620 — TURN LEFT INTO AND ALONG P55 — PICK UP AND DROP OFF MALL AND ALONG R50 — TURN RIGHT INTO AND ALONG R50 — PICK UP AND DROP OFF ALONG R620 — TURN LEFT INTO AND ALONG P55 — PICK UP AND DROP OFF ALONG R620 — TURN RIGHT INTO AND ALONG P55 — PICK UP AND DROP OFF ALONG R620 — TURN RIGHT INTO AND ALONG R102 — PICK UP AND RADI ALONG R51 — PICK UP AND DROP OFF ALONG R620 — TURN RIGHT INTO AND ALONG R102 — PICK UP AND ALONG RYDER ST INTO PORT SHEPSTONE TAXI ELA DR, TURN RIGHT INTO AND ALONG RYDER ST INTO PORT SHEPSTONE TAXI |

|       | <b>transport</b> Department:         Transport         Province of KwaZulu-Natal  | <b>GAZETTE</b><br>LGKZNG48-2023-MAR<br>REGION: ALL   |
|-------|---|--|
| 12.28 | KZPRERC2742738 - 1.3 GAMALAKHE TO PORT SHEPSTONE  |  |
|       | FORWARD JOURNEY   |  |
| 12.29 | ROM APPROVED TAXI RANK IN GAMALAKHE, TURN LEFT INTO AND ALONG RAY NKC<br>PROCEED TO D2125 WHICH BECOMES P482, PROCEED TO LAMALIA, TURN RIGHT INT<br>AVENUE / QUARRY RD — PICK UP AND DROP OFF AT EXTENSION 8 — RETURN AND<br>JOIN R61, EXIT FREEWAY AT MARBURG, TURN LEFT INTO AND ALONG N2, TURN RIGH<br>—TURN LEFT INTO AND ALONG SLIPWAY RD TURN RIGHT INTO PORT SHEPSTONE T,<br>GAMALAKHE, FOLLOW ROUTE AS PER 1.3 ABOVE UP TO QUARRY RD, TURN RIGHT INTO<br>ALONG ALEXANDER AVENUE, TURN RIGHT INTO AND ALONG N2, TURN RIGHT INTO<br>ALONG ALEXANDER AVENUE, TURN RIGHT INTO AND ALONG JELICOE / TEDDER AV<br>AVENUE —TURN RIGHT INTO AND ALONG LINKS RD, TURN LEFT INTO AND ALONG BK<br>/ WARTSKI DR— PICK UP AND DROP OFF AT SEASLOPE / MARGATE HOSPITAL / CHEC<br>DROP OFF NEXT TO MARGATE POLICE STATION / PAVILION — TURN LEFT INTO AND<br>SHOPRITE, PRICE AND PRIDE — TURN LEFT INTO AND ALONG MARINE DR, PROCEEL<br>DR — TURN RIGHT INTO AND ALONG R820, PROCEED WITH R820 PICK UP AND DROP<br>TRADE DEPOT, BIRD PARK, UVONGO, ST MICHAEL - ON — SEA, ABRIE SPIES, ESKOM<br>ALONG P55, TURN LEFT INTO AND ALONG R820 — PICK UP AND DROP<br>FROCEED WITH P55, TURN LEFT INTO AND ALONG R620 — PICK UP AND DROP OFF<br>PROCEED WITH P55, TURN LEFT INTO AND ALONG R620 — PICK UP AND DROP OFF<br>/ INTO AND ALONG BAZLEY ST — PICK UP AND DROP OFF NEXT TO OPRT SHEPSTONE<br>BAZLEY ST — PICK UP AND DROP OFF ALONG BAZLEY ST — TURN LEFT INTO AND ALONG BAZLEY ST — TICK UP AND DROP OFF A DRUT UPART LEFT INTO AND ALONG BAZLEY ST — PICK UP AND DROP OFF ALONG BAZLEY ST — TURN LEFT INTO AND ALONG BAZLEY ST — TURN LEFT INTO AND ALONG BAZLEY ST — TICK UP AND DROP OFF ALONG BAZLEY ST — TURN LEFT INTO AND ALONG BAZLEY ST — TURN LEFT INTO AND ALONG BAZLEY ST — TURN LEFT INTO AND ALONG BAZLEY ST — TURK UP AND DROP OFF ALONG BAZLEY ST — TURN LEFT INTO AND ALONG RYDER ST — TICK UP AND DR<br>WITH RYDER ST INTO PORT SHEPSTONE TAXI RANK. | TO AND ALONG P200, TURN LEFT INTO AND ALONG WINGATE<br>TURN LEFT INTO AND ALONG WINGATE AVENUE / SEASLOPE RD,<br>HT INTO AND ALONG P196 — PICK UP AND DROP OFF EN ROUTE<br>AXI RANK OR ALTERNATIVELY FROM APPROVED TAXI RANK IN<br>ITO AND ALONG WINGATE AVENUE, TURN LEFT INTO AND<br>ENUE — PICK UP AND DROP OFF ALONG JELLICOE / TEDDER<br>DBBY LOCK, LOUIS BOTHA AVENUE, TURN RIGHT INTO LAWENSKI<br>XERS — PROCEED INTO AND ALONG ERASMUS RD PICK UP AND<br>ALONG UPLANDS RD — PICK UP AND DROP OFF NEXT TO<br>O WITH MARINE DR — PICK UP AND DROP OFF ALONG MARINE<br>OFF ALONG R620 IE CROSSROADS, SPAR SUPERMARKET,<br>I, SHELLY BEACH, PROCEED WITH R620, TURN LEFT INTO AND<br>— PICK UP AND DROP OFF NEXT TO SOUTH COAST TOYOTA —<br>IS — PICK UP AND DROP OFF NEXT TO SOUTH COAST TOYOTA —<br>IS — PICK UP AND DROP OFF NEXT TO SOUTH COAST TALL —<br>ALONG R620 — TURN RIGHT INTO AND ALONG R102, TURN LEFT<br>E HOSPITAL — RETURN AND TURN LEFT INTO AND ALONG<br>LONG CONNOR / MC ARTHUR ST, TURN RIGHT INTO AND ALONG      |
| 12.29 | KZPRERC2742836 - 1.4 GAMALAKHE TO MARGATE   |  |
|       | FORWARD JOURNEY<br>FROM APPROVED TAXI RANK IN GAMALAKHE TURN RIGHT INTO AND ALONG RAY NK<br>UP AND DROP OFF EN ROUTE — RETURN AND LEFT INTO AND ALONG D2125, TURN I<br>INTO AND ALONG D202, TURN RIGHT INTO AND ALONG R620, PROCEED WITH R620 –<br>ALONG MARINE DR.— PICK UP AND DROP OFF EN ROUTE — TURN RIGHT INTO AND A<br>TO PAVILLION / MARGATE POLICE STATION — -PICK UP AND DROP OFF NEXT TO PIC<br>TAXI RANK  | LEFT INTO AND ALONG D2125, PROCEED TO P482, PROCEED<br>- PICK UP AND DROP OFF ALONG R620 —TURN LEFT INTO AND<br>LLONG UPLANDS / ERASMUS ST PICK UP AND DROP OFF NEXT   |
|       | RETURN JOURNEY  |  |
| 12.30 | RETURN TO GAMALAKHE TOWNSHIP GENERALLY ALONG THE FORWARD ROUTE IN F<br>KZPRERC2742934 - 1.8 GAMALAKHE TO MARGATE BY WAY OF PORT SHEPSTONE   | REVERSE.   |
| 12.30 |   |  |
|       | FORWARD JOURNEY<br>FROM APPROVED TAXI RANK IN GAMALAKHE TOWNSHIP, TURN LEFT ONTO D916, TU<br>P200 — PICK UP & DROP OFF AT IZOTSHA, EMNQAMULEZWENI (OR ALTERNATIVELY<br>ONTO MARINE DR TO PORT SHEPSTONE) SKOGHEIM - TURN RIGHT ONTO N2 AT MAF<br>P196/ MAIN HARDING RD/ NELSON M&LLA DR - PICK UP & DROP OFF OPPOSITE BATTE<br>ONTO RYDER STREET, TURN RIGHT ONTO DENNIS SHEPSTONE/ MITCHELL DR, TURN<br>BAZLEY ST - PICK UP & DROP OFF OPPOSITE GAWINI WATER SUPPLY, HIBISCUS & P<br>PICK UP & DROP OFF OPPOSITE BATTERY CENTRE - RETURN TO BAZLEY ST. TURN I<br>GUT ONTO P55, TURN LEFT ONTO ROUND - ABOUT, PROCEED TO SOUTH COAST TM<br>MOTORS ETC - PICK UP & DROP OFF OPPOSITE ESVOITE COAST TOYOTA - RETURN 1X<br>SOUTH COAST MALL PICK UP & DROP OFF ZONE - PICK UP & DROP OFF - RETURN 1X<br>& DROP OFF AT SHELLY BEACH, OPPOSITE ESKOM, SURF BAY, ST MICHAEL'S ON S<br>ENKONGWENI, -TURN LEFT ONTO MARINE DR PICK UP & DROP OFF IN MARGATE TO<br>RD, PROCEED ONTO WARTSKI/ LAWENSKI DR, TURN LEFT ONTO ROOSEVELDT ST, TT<br>TO ALEX&ER RD, TURN RIGHT ONTO WINGATE AVE/ SEASLOPE RD, TURN LEFT ONTO<br>COMMUTERS AT KWAMASINENGE SETTLEMENT - RETURN TO TURGATE AVE, CROSS<br>AVE 10 — PICK UP & DROP OFF COMMUTERS EN ROUTE — TURN LEFT ONTO BAUHAF<br>FLAMBOYANT AVE 3, WATTLE RD, FIR AVE, TURN RIGHT ONTO BAUHANIA AVE, TURN<br>TURN RIGHT ONTO JELLICOE / TEDDER ST, TURN NEFT ONTO BAUHANIA AVE, TURN<br>TURN RIGHT ONTO JELLICOE / TEDDER ST, TURN NEFT ONTO BAUHANIA AVE, TURN<br>PICK UP & DROP OFF OPPOSITE ARGATE MIDDLE SCHOOL TURN LEFT ONTO LOUIS  | TURN RIGHT ONTO D440 TO CRESTON COLLEGE, TURN LEFT<br>RBURG - PICK UP & DROP OFF AT MARBURG - TURN LEFT ONTO<br>S, MARBURG CLINIC, BP GARAGE, TAJ HOTEL - TURN RIGHT<br>N LEFT ONTO ARTHUR ST/ CONNOR ST, TURN RIGHT ONTO<br>ORT SHEPSTONE HOSPITAL, TURN LEFT ONTO COOLEY ST -<br>RIGHT ONTO R102, TURN LEFT ONTO R620 - PICK UP & DROP OFF<br>GARM, DAWN VIEW, BEACH TERMINUS, MYOLA, DR INN - TURN<br>OYOTA, BMW, HINO, PG GLASS, SIGNL&, MIDAS, GENERAL<br>D ROUND - ABOUT, TURN RIGHT ONTO P55 - TURN LEFT ONTO<br>TURN LEFT ONTO P55, TURN RIGHT ONTO MARINE DR - PICK UP<br>KANNER, SUPERMARKET, UVONGO BIRD PARK, MANABA,<br>WM TURN RIGHT ONTO UPL&S RD, TURN RIGHT ONTO FASMUS<br>URN RIGHT ONTO JELLICOE/ TEDDER ST, PROCEED STRAIGHT<br>D EXTENSION &/ QUARRY RD - PICK UP & DROP OFF<br>S WINGATE AVE ONTO BAUHANIA AVE 45, TURN LEFT ONTO FIR<br>INIA AVE 15, TURN LEFT ONTO AZALEA ST 9, 93, LEFT ONTO<br>ILEFT ONTO WINGATE AVENUE, TURN LEFT ONTO ALEX&ER RD,<br>IER ST/ PAUL RD/ ARTHUR ST/ LIONEL ST OR VAN RIBBEEK ST- |
| 12.31 | KZPRERC2743032 - 1.6 GAMALAKHE TO PORT SHEPSTONE  |  |
|       | FORWARD JOURNEY<br>FROM APPROVED TAXI RANK IN GAMALAKHE, MARGATE GAMALAKHE TAXIS PROCEE<br>FROM MARGATE, MARGATE - GAMALAKHE TAXI ASSOCIATION'S TAXIS, PICK UP PAS:<br>RIGHT ONTO UPL&S / ERASMUS RD - PICK UP COMMUTERS OPPOSITE PRICE & PRID<br>WARTSKI DRIVE - PICK UP & DROP OFF NEXT TO PICK NP PAY, - TURN LEFT ONTO RO<br>AVE, TURN LEFT INTO & ALONG ALEX&ER AVE - PICK UP & DROP OFF BROUTE - TU<br>LEFT INTO & ALONG QUARRY RD, PROCEED TO EXT & PICKUP & DROP OFF BEYOND<br>QUARRY RD, TURN RIGHT INTO & ALONG WINGATE AVE, TURN LEFT INTO & ALONG O<br>AVE TURN RIGHT INTO & ALONG WINGATE AVE, TURN RIGHT INTO & ALONG DA<br>AUONG TEDDER AVE, TURN RIGHT INTO & ALONG ROOSEVELDT ST, PROCEED INTO<br>SEASLOPES, MARGATE HOSPITAL, SHOPRITE, PROCEED TO ERASMUS ST, TURN LEF<br>DROP NEXT TO PORT SHEPSTONE HIGH SCHOOL, PORT SHEPSTONE / HIBISCUS HO<br>CONNOR ST, TURN LEFT INTO & ALONG REYNOLDT ST, TURN LEFT INTO & ALONG DI<br>SHEPSTONE JUNIOR / SENIOR PRIMARY / SUID NATAL HIGH SCHOOL ROTINT TO POR<br>TURN RIGHT INTO & ALONG REMOLT ST, TURN RIGHT INTO & ALONG DI<br>SHEPSTONE JUNIOR / SENIOR PRIMARY / SUID NATAL HIGH SCHOOL ROTEN RIOD DI<br>SHEPSTONE JUNIOR / SENIOR PRIMARY / SUID NATAL HIGH SCHOOL ROTEN RIGHT<br>TURN LEFT INTO & ALONG BCOMBE ST / NELSON M&ELA DR, TURN RIGHT INTO PO   | SENGERS FROM MARGATE TOWN USING MARINE DR, TURN<br>E, SHOPRITE, MARGATE POLICE STATION, PROCEED TO<br>OSEVELDT ST, TURN RIGHT INTO & ALONG TEDDER JELLICOE<br>IRN RIGHT INTO & ALONG SEASLOPES / WINGATE AVE, TURN<br>/ AT OR NEAR THE TESTING GROUND, RETURN STILL USING<br>ALEXAER AVE, TURN RIGHT INTO & ALONG JELLICOE / TEDDER<br>3BY LOCK, TURN RIGHT ONTO LINKS RD, TURN LEFT INTO &<br>& ALONG WARTSKI DR PICK UP & DROP OFF NEXT TO<br>TT INTO & ALONG UPL&S RD TURN LEFT INTO & ALONG MARINE<br>IT ONTO RIO2, TURN LEFT INTO & ALONG GALEY ST PICK UP &<br>SPITAL, UGU WATER SUPPLY - TURN RIGHT INTO & ALONG<br>ENNIS SHEPSTONE ST, TURN LEFT INTO & ALONG RYDER ST,   |

| ×               |  |  | 0 4 7FTTF  |  |  |
|-----------------|--|--|--|--|--|
| 2               | transport  |  | GAZETTE  |  |  |
| 2               | Department:<br>Transport   |  | LGKZNG48-2023-MAR  |  |  |
| -               | Province of KwaZulu-Natal  |  | REGION: ALL  |  |  |
| 1)              | Application Number: APP0151227   | 2)   | Gazette Number: LGKZNG48-2023-MAR  |  |  |
| 3)              | Applicant: BC NJAKAZI<br>ID NO. 8602275688088<br>Association: GAMALAKHE TAXI OWNERS ASSOCIATION  | 4)   | Applicant Address:<br>LOT 440 RAY NKONYENI ROAD<br>GAMALAKHE LOCATION<br>WARD 05<br>4240   |  |  |
| 5)              | Existing Licence Holder: NOT APPLICABLE<br>ID NO. NOT APPLICABLE   | 6)   | Existing Licence Holder Address:<br>NOT APPLICABLE   |  |  |
| 7)<br>9)<br>11) | Type of application: NEW OPERATING LICENCE<br>Vehicle Type: MINIBUS<br>Region: UGU-OGWINI  | 8)<br>10)  | <b>Operating Licence Number:</b> NOTAVAILABLE<br>1 X 15 (SEATED) + 0 (STANDING)  |  |  |
| ,<br>12.1       | 2206EX22067A00055114 - GAMALAKHE TO PORT SHEPSTONE VIA SHEL  | LLY BEACH R  | OUTE DESRIPTION:   |  |  |
|                 | FROM GAMALAKHE TOWNSHIP, OUR TAXIS PROCEED STRAIGHT TO S<br>PROCEED TO R620, TURN RIGHT ONTO R012, TURN LEFT ONTO BAZLE<br>SHEPSTONE STREET AND BACK, TURN LEFT ONTO RYDER STREET, T<br>LEFT ONTO MBANGO VALLEY AND BACK, TURN LEFT ONTO ALBERVILI<br>ROAD,TURN RIGHT ONTO N2 AND BACK TO R102, TURN LEFT ONTO M.<br>STREET OR STRAIGHT TO AIKEN STREET, TURN RIGHT ONTO R102/ N2<br>ABOVE.<br>STOPPING POINTS.  | EY STREET, T<br>URN LEFT ON<br>LE ROAD, TUI<br>AIN HARDING   | URN RIGHT ONTO REYNOLD STREET, TURN LEFT ONTO DENNIS<br>ITO BAZLEY STREET, TURN LEFT ONTO REYNOLD STREET, TURN<br>RN LEFT ONTO UMZIMKHULU SUGAR MILL ROAD /OLD DURBAN<br>I THROUGH ESCOMBE STREET, TURN RIGHT ONTO REYNOLD   |  |  |
|                 | FROM GAMALAKHE TOWNSHIP, INKULU, EMQOLOMBENI, QINABOUT, I<br>PASSENGERS IN THE FOLLOWING AREA: ST MICHAELS, SURF BAY, M<br>DRIVE IN NASH SERVICE STATION, ESAVIDI TECHNICAL COLLEGE, ZEE<br>SHEPSTONE PROVINCIAL HOSPITAL, PORT SHEPSTONE POST OFFICE<br>SCHOOL, PORT SHEPSTONE JUNIOR PRIMARY, PORT SHEPSTONE SE<br>SHEPSTONE PRIMARY, PORT SHEPSTONE SECONDARY SCHOOL, JAI<br>PRIMARY, MERLEWOOD SECONDARY, MARBURG SECONDARY, MERLE<br>APPROVED.  | YOLA, BEAXH<br>BRA-MBANGC<br>SHOPRITE C<br>NIOR PRIMAR<br>HINDU PRIMA  | I TERMINUS, DAWN VIEW, OLD MAC DONALD, SHELLY BEACH,<br>VALLEY, OGWINI REGIONAL OFFICE, PICKS PAY, PORT<br>CHECKERS, O.K. FURNITURE STORE, PORT SHEPSTONE HIGH<br>RY, SUID-NATAL HOERSKOOL, SUID-NATAL PRIMERE SKOOL, PORT<br>RY, R.A. ENGAR PRIMARY, MARBURG PRIMARY, MERLEWOOD   |  |  |
| 12.2            | 2206EX22067A00056412 - GAMALAKHE TO PORT SHEPSTONE ROUTE D   | DESCRIPTION  | :  |  |  |
|                 | FROM GAMALAKHE TOWNSHIP, TURN LEFT ONTO IZOTSHA/ OLD MAIN BUSHVALE ROAD, TURN RIGHT ONTO R102, TURN LEFT ONTO MAIN HARDING ROAD TO ESCOMBE STREET, TURN RIGHT ONTO AIKEN STREET, TURN LEFT ONTO REYNOLD STREET, TURN LEFT ONTO BAZLEY STREET, TURN RIGHT ONTO N2/R102, TURN LEFT ONTO RA20, TURN LEFT ONTO MARINE DRIVE, TURN LEFT TO MARGATE TOWN, TURN RIGHT ONTO BAZLEY STREET, TURN RIGHT ONTO N2/R102, TURN LEFT ONTO RA20, TURN LEFT ONTO MARINE DRIVE, TURN LEFT TO MARGATE TOWN, TURN RIGHT ONTO BAZLEY STREET, TURN RIGHT ONTO N2/R102, TURN LEFT ONTO RA20, TURN LEFT ONTO MARINE DRIVE, TURN LEFT TO TO TEDDER ROAD AND BACK, TURN LEFT ONTO BOBBY LOCK ROAD, TURN ONTO UNIS BOTH AVENUE, TURN LEFT ONTO LINKS ROAD, PROCEED TO BOBBY LOCK ROAD, AND TURN RIGHT ONTO BUSHVALE ROAD OR FROM BOBBY LOCK ROAD TURN RIGHT TO LINKS ROAD, TURN LEFT TO TEDDER ROAD, AND DROP OF PASSENGERS FROM THE FONTO BUSHVALE ROAD TO GAMALAKHE OR BACK TO PORT SHEPSTONE. STOPPING POINTS: PICK UP AND DROP OF PASSENGERS FROM THE FOLLOWING AREAS- GAMALAKHE TOWNSHIP, INKULU, QINABOUT, ESIGEDLENI, KWAXABA, EMQOLOMBENI, MARBURG, PORT SHEPSTONE TOWN, ZEBRA / MBANGO VALLEY, OGWINI REGIONAL OFFICE, NASH SERVICE STATION, PORT SHEPSTONE / ESAVIDI TECHNICAL COLLEGE, PORT SHEPSTONE HOSPITAL, PICK 'N PAY, PORT SHEPSTONE POST OFFICE, O.K. FURNITURE, SHOPRITE CHECKERS, OLD MAC DONALD, DAWN VIEW, BEACH TERMINUS, MYOLA, SURF BAY, ST MICHAEL'S SHELLY BEACH, ESKOM, IVUNURE, SHOPRITE CHECKERS, SHOP AND ADA, DAWN VIEW, BEACH TERMINUS, MYOLA, SURF BAY, ST MICHAEL'S SHELLY BEACH, ESKOM, IVUNGW, CHECKERS, SHOPRITE TOWN, CHECKERS, SHOPRITE TOWN, CHECKERS, SHOPRITE TOWN, CHECKERS, SHOPRITE TOWN, CHECKERS, SHOPRITE CONS, SHOPRITE CONS, SHOPRITE TOWN, CHECKERS, SHOPRITE T |  |  |  |  |
| 12.3            | 2206EX22067A00056413 - GAMALAKHE TO PORT SHEPSTONE VIA IZOT  | SHA  |  |  |  |
|                 | FROM GAMALAKHE TOWNSHIP PROCEED TO LAMALIA, TURN LEFT ONTO IZOTSHA/ BUSHVALE ROAD, PROCEED TO MARBURG, TURN LEFT ONTO<br>HARDING ROAD/ N2 AND BACK, TURN LEFT ONTO UMZIMKHULU SUGAR MILL ROAD, TURN RIGHT ONTO ALBERSVILLE ROAD, TURN RIGHT ONTO<br>MBANGO VALLEY ROAD AND BACK, TURN RIGHT ONTO ALBERSVILLE ROAD, PROCEED ONTO REYNOLD STREET, TURN RIGHT ONTO DENNIS PORT<br>SHEPSTONE STREET, PROCEED TO MARINE DRIVE AND BACK, TURN RIGHT ONTO REYNOLD STREET, TURN RIGHT ONTO DENNIS PORT<br>ONTO R102, TURN LEFT ONTO R102, TURN LEFT ONTO ALBERSVILLE ROAD, PROCEED ONTO REYNOLD STREET, TURN RIGHT ONTO DENNIS PORT<br>SHEPSTONE STREET, PROCEED TO MARINE DRIVE AND BACK, TURN RIGHT ONTO REYNOLD STREET, TURN LEFT ONTO BAZLEY STREET, TURN LEFT<br>ONTO R102, TURN LEFT ONTO R102, TURN LEFT ONTO ALBERSVILLE ROAD, PROCEED ONTO REYNOLD STREET, AND BACK TO GAMALAKHE.<br>STOPPING POINTS: GAMALAKHE - MARGATE TAXI OWNERS ASSOCIATION'S TAXIS TRANSPORT PASSENGERS FROM GAMALAKHE TOWNSHIP,<br>IMKULU, OINABOUT, ESIGEDLENI, EMOOLOMBENIAND THEMBALIHLE FULL OF PASSENGERS PICKING AND DROPPING OF PASSENGERS IN THE<br>FOLLOWING AREA-: IZOTSHA, EMNQAMULEZWENI, SKOGHEIM, MARBURG BATES AND PORT SHEPSTONE TOWN, PICK AND DROP OFF LEARNERS AT<br>MARBURG SECONDARY, MELERWOOD SECONDARY, MERLEYWOOD PRIMARY, MERLEWOOD PRE-PRIMARY. MARBURG PRIMARY, R A ENGAR<br>PRIMARY, PORT SHEPSTONE PRIMARY, JAI HINDU PRIMARY, PORT SHEPSTONE SECONDARY, PORT SHEPSTONE JUNIOR AND SENIOR PRIMARY,<br>SUID-NATAL HOERSKOOL. PORT SHEPSTONE PROVINCIAL HOSPITAL, PORT SHEPSTONE HIGH SCHOOL, PICK 'N PAY, PORT SHEPSTONE POST<br>OFFICE, O.K. FURNITURE, SHOPRITE CHECKERS AND BACK TO GAMALAKHE TOWNSHIP.   |  |  |  |  |
| 12.4            | 2206EX22067A00056418 - GAMALAKHE VIA MARGATE TO PORT SHEPS   | TONE ROUTE   | DESCRIPTION  |  |  |
|                 | MARGATE - GAMALAKHE TAXI OWNERS ASSOCIATION TAXIS FROM TH<br>MARGATE USING MARINE DRIVE, TURN RIGHT ONTO ERAMUS ROAD, I<br>ALEXANDER ROAD, TURN RIGHT ONTO TEDDER STREET, PROCEED T<br>ROAD, PROCEED TO ROOSEVELDT STREET, WARSTKI DRIVE, TURN L<br>LEFT ONTO BAZLEY STREET, TURN RIGHT ONTO CONNER STREET, TI<br>STREET, AND BACK TO RYDER STREET, TURN RIGHT ONTO ESCOMBE<br>STREET, TURN LEFT ONTO MBANUO VALLEY ROAD AND BACK, TURN I<br>ROAD, TURN RIGHT ONTO N2 AND BACK. TURN LEFT ONTO MAIN HARI<br>THE SAME ROUTE AS MENTIONED ABOVE. STOPPING POINTS: OUR TA<br>PASSENGERS FROM THE FOLLOWING AREAS: CHECKERS, PRIDE AND<br>CHECKERS, MARGATE SPORTS SCHOOL, MARGATE PRE - PRIMARY, V<br>MARGATE AIRPORT, EZIMSIMBINI, JUSTRE PLAITINU, KWAMALANDELA<br>EZINYOWINI, KOMITI, ST MICHAEL'S, SURF BAY, ESKOM, SHELLY BEAC<br>SERVICE STATION, PORT SHEPSTONE/ESYIDI TECHNICAL COLLEGE, D<br>NPAY, PORT SHEPSTONE HIGH SCHOOL, PORT SHEPSTONE PROVING<br>SENIOR PRIMARY, SUID NATAL HOER SKOOL, PORT SHEPSTONE FONDE SENIOR<br>JAHINDU, MARBURG PRIMARY, MERLERWOOD PRIMARY, MERLEWOOD<br>BACK TO MARGATE USING THE ABOVE MENTIONED ROUTE. DECISION  | PROCEED TC<br>O LOUIS BOT<br>EFT ONTO RE<br>JRN LEFT ON<br>E STREET, TU<br>LEFT ONTO A<br>DING ROAD, I<br>AXIS FROM O<br>J PRIDE, MAR<br>/ILLAGE OF H<br>A, KWAGXAG)<br>CH, MYOLA, B<br>DUWINI REGIC<br>CIAL HOSPITA<br>IOR PRIMARY<br>D PRE/PRIM/ | WARSTKI DRIVE, ROOSEVELDT STREET, TURN RIGHT ONTO<br>HA AVENUE, LINKS ROAD, BOBBY LOCK AND BACK TO PETER<br>20, PROCEED TO MARINE DRIVE, TURN RIGHT ONTO R102, TURN<br>TO REYNOLD STREET, TURN LEFT ONTO DENNIS SHEPSTONE<br>RN LEFT ONTO ROBINSON STREET, TURN LEFT ONTO REYNOLD<br>LBERSVILLE ROAD, TURN LEFT ONTO UMZIMKHULU/OLD DURBAN<br>PROCEED TO ESCOMBE STREET, RETURN TO MARGATE USING<br>UR PICK UP POINTS IN MARGATE PICK UP AND DROP OFF<br>GATE TOWN, MARGATE POLICE STATION, PICK 'N PAY, SHOPRITE<br>APPINESS, MARGATE POLICE STATION, PICK 'N PAY, SHOPRITE<br>APPINESS, MARGATE POLICE STATION, PICK 'N PAY, SHOPRITE<br>APPINESS, MARGATE POLICE STATION, PICK 'N PAY, SHOPRITE<br>APPINES, MARGATE POLICE STATION, PICK 'N PAY, SHOPRITE<br>MARGATE BOLY, ENKONGWENI, MANABA,<br>EACH TERMINUS, DRIVE INN, DAWN VIEWOLD MAC DONALD, NASH<br>ONAL OFFICE, OSLO BEACH, /ZEBRA'U UMBAUGO VALLEY, PICK<br>L, PORT SHEPSTONE JUNIOR PRIMARY, PORT SHEPSTONE<br>', PORT SHEPSTONE PRIMARY, PORT SHEPSTONE SECONDARY,<br>ARY, MERLEWOOD SECONDARY, MARBURG SECONDARY, AND |  |  |

|      | 1000  |  |   |   |
|------|---|--|---|---|
|      |   | transport  |   | GAZETTE   |
| Q'   |   | Department:  |   | LGKZNG48-2023-MAR   |
| - 🥰  |   | Transport Province of KwaZulu-Natal  |   | REGION: ALL   |
| 12.5 | 2206EX2206EZ0   | 0055111 - GAMALAKHE TO MARGATE.  |   |   |
| 12.0 | FROM GAMALAI<br>TURN LEFT ONI<br>PASS SEASLOP<br>MARINE DRIVE,<br>SHEPSTONE ST<br>ONTO MBANGO   | KHE TAXI RANK, TURN RIGHT INTO BUSH<br>TO LOUIS BOTHA AVENUE, TURN RIGHT I<br>ES, PROCEED TO WARTSKI DRIVE, THRO<br>TURN RIGHT ONTO R102, TURN LEFT ON<br>REET AND BACK, TURN LEFT ONTO RYD<br>VALLEY ROAD AND BACK TO ALBERSVII   | DUGH ERASMUS ROAD, TURN RIGHT ONTO MAF<br>ITO BAZLEY STREET, TURN LEFT ONTO REYNO<br>ER STREET, TURN RIGHT ONTO ESCOMBE STR   | ROAD, TURN RIGHT ONTO ROOSEVELDT ROAD,<br>RINE DRIVE, PROCEED TO R620 THROUGH TO<br>ILD STREET, TURN LEFT ONTO DENNIS<br>KEET, TURN LEFT ONTO REYNOLD, TURN LEFT<br>GAR MILL ROAD PROCEED TO MARBURG, TURN  |
|      | STOPPING POIN   | ITS.   |   |   |
|      | UP AND DROPP<br>HOSPITAL MARI<br>STATION, VILLA<br>EZINYONINI, IVU<br>SERVICE STATI<br>PAY, PORT SHE<br>SHEPSTONE HII<br>SHEPSTONE PF   | ING OFF PASSENGERS IN THE FOLLOWI<br>GATE SPORT SCHOOL, MARGATE PRE-P<br>GE OF HAPPINESS, CHECKERS, PICK N I<br>JNGU, IKOMITI ST MICHAEL'S SURF BAY,<br>ON, PORT SHEPSTONE / ESAVIDI TECHN<br>PSTONE PROVINCIAL HOSPITAL, PORT S<br>GH SCHOOL, PORT SHEPSTONE JUNIOR<br>(IMARY SCHOOL, PORT SHEPSTONE SEC<br>OL, R.A ENGAR PRIMARY SCHOOL, MER   | NG AREA: MARGATE EXTENSION 3&7, EZINSIME<br>RIMARY SCHOOL, MARGATE PRIMARY SCHOOL<br>74Y, SHOPRITE CHECKERS, KWAMALANDELA, I<br>SHELLY BEACH, MYOLA BEACH TERMINUS, OLI<br>ICAL COLLEGE, OGWINI REGIONAL OFFICE, OS<br>SHEPSTONE POST OFFICE, SHOPRITE CHECKEI<br>PRIMARY SCHOOL, PORT SHEPSTONE SENIOR   | ., SOUTH COAST ACADEMY, MARGATE POLICE<br>(WAGXAGXA, ENKONGWENI, MANABA,<br>D MAC DONALD, DRIVE-IN, DAWN VIEW, NASH<br>LO BEACH, ZEBRA/MBANGO VALLEY, PICK 'N<br>RS IN PORT SHEPSTONE TOWN, PORT<br>& PRIMARY, SUID-NATAL HOERSKOOL, PORT<br>., MARBURG SECONDARY SCHOOL, MARBURG   |
| 12.6 | 2206EX2206EZ0   | 0056417 - GAMALAKHE VIA MARGATE VIA  | A IVUNGU/ST MICHAEL/SHELLY BEACH/IZOTSHA  | ROUTE DESCRIPTION:  |
|      | ESKOM, SHELLY<br>TO WARSTKI DF<br>LOCK AND BACI<br>ASSOCIATION'S<br>QIMAABOUT, ES<br>HAPPINESS, MA  | Y BEACH AND BACK STILL USING MARINI<br>RIVE ONTO ROOSEVELDT STREET PICKII<br>K, USING THE SAME ROUTE AS MENTION<br>TAXIS PICK UP AND DROP OFF PASSEN<br>SIGEDLENI, KWAXABA, ST MICHAELS, SH<br>IRGATE PRIVATE HOSPITAL, MARGATE S<br>U, LUSTRE PLATING OR VIA ZOTSHA US  | NTO LAMALIA STRAIGHT TO ST MICHAEL'S, TUR<br>E DRIVE, TURN LEFT INTO MARGATE TOWN, TUI<br>IG UP AND DROPPING OF PASSENGERS, PROC<br>IED - ABOVE BACK TO GAMALAKHE TOWNSHIP,<br>GERS FROM GAMALAKHE TOWNSHIP, INKULU,<br>ELLY BEACH, IVUNGU EZINYONINI, MANABA, EN<br>PORT SCHOOL, MARGATE PRE-PRIMARY, MAR<br>NG BUSHYVALE ROAD ZOTSHA, TURN RIGHT C  | EED ONTO TEDDER STREET, ACROSS BOBBY<br>STOPPING POINTS: MARGATE - GAMALKHE<br>THEMBALIHLE, EMQOLOMBENI, ENSAMUWINI,<br>IKONGWENI, MARGATEIN TOWN, VILLAGE OF<br>GATE PRIMARY, SOUTH COAST ACADEMY,   |
| 12.7 | KZPRERC27249  | 3/1 - 1.4 GAMALAKHE TO MARGATE   |   |   |
|      | ALTERNATE RO  | UTE 2  |   |   |
|      | FORWARD JOUI  | RNEY   |   |   |
|      | ALONG D202, TI<br>5 / VIENNA DR. I<br>UVONGO — TUF<br>OFF EN ROUTE<br>SEASLOPES RD<br>TURN LEFT INTO<br>INTO AND ALON<br>COLLINGWOOD<br>RETIEF ST 67 —<br>MC CULLUM RD<br>AND ALONG MA<br>ALONG TEDDEF<br>DROP OFF NEX<br>PUBLIC LIBRAR<br>NORTH DR —<br>PUBLIC LIBRAR<br>NORTH DR —<br>DE — 62 AN D BAC<br>LEFT INTO AND<br>EMOYENI TAXI I | JRN LEFT INTO AND ALONG HILLSIDE CF<br>30ND AVE / TURN RIGHT INTO AND ALON<br>AN RIGHT INTO AND ALONG WADEBRIDG<br>RETURN TO UVONGO DR TURN RIGHT II<br>, TURN LEFT INTO AND ALONG BAUHANI<br>D AND ALONG AZALEA ST 9, 93, TURN LE<br>G WINGATE AVE, TURN LEFT INTO AND ALONG RO<br>184 44, TURN LEFT INTO AND ALONG RO<br>89 — 1, TURN RIGHT INTO AND ALONG RO<br>89 — 1, TURN RIGHT INTO AND ALONG RO<br>80 — 1, TURN RIGHT INTO AND ALONG RO<br>10 CR 10 CR 1 | ROUTE AS PER 1.4 ABOVE UP TO R620 AT ST M<br>IESC., NOLANGENI RD 5 — 84, FAIRWAY 1— 17'<br>IG MARINE DR, TURN RIGHT INTO AND ALONG G<br>IE RD, TURN LEFT INTO AND ALONG PIONEER F<br>ITO AND ALONG R620 PICK UP AND DROP OFF<br>ITO AND ALONG FLAMBOYANT AVE — PICK<br>AUVE 45, TURN RIGHT INTO FIR AVE 10, TURN<br>FT INTO AND ALONG FLAMBOYANT AVE — PICK<br>ALUY RD 36 —42 PICK UP AND DROP OFF EN RO<br>EVELDT ST, TURN LEFT INTO AND ALONG VAN<br>AWENSKI DR, TURN LEFT INTO AND ALONG LE<br>S JAN SMUTS AND BACK, PROCEED TO LOUIS B<br>ND DROP OFF AT SEASLOPES TURN RIGHT INT<br>V LEFT INTO AND ALONG MURROE AVE 2 — 28 I<br>OF APPINESS — OR TURN RIGHT INTO AND<br>DR 27 -2, PROCEED TO SEAVIEW RD 67 - 24, TU<br>OP OFF NEXT TO SHOPRITE — TURN RIGHT INT | TO VENICE DR / BERON DR / GRINDEWALD DR<br>OSTEN DR 28, 32 PICK UP AND DROP OFF AT<br>D/UVONGO DR / D687 PICK UP AND DROP<br>ALONG R620 TURN RIGHT INTO AND ALONG<br>ILETT INTO AND ALONG BAUHANIA AVE 15,<br>( UP AND DROP OFF EN ROUTE TURN LEFT<br>FF EN ROUTE PROCEED INTO AND ALONG<br>UTE TURN RIGHT INTO AND ALONG PIET<br>NIEKERK ST, TURN RIGHT INTO AND ALONG<br>ONARD ST / BERMAN RD, TURN RIGHT INTO<br>OTHA AVE 2 26, TURN LEFT INTO AND<br>PICKUP AND DROP OFF NEXT OT MARGATE<br>JESSE DR, TURN LEFT INTO AND ALONG<br>ALONG JENKINS, PROCED TO CAMPBELL RD<br>RN RIGHT INTO AND ALONG VALLEY RD, TURN |
|      | RETURN ROUTE  |  |   |   |
| 12.8 |   | MALAKHE TOWNSHIP GENERALLY ALON<br>33 - 1.5 GAMALAKHE TO SOUTH COAST N   |   |   |
|      | FORWARD ROU   | TE   |   |   |
|      | ROAD, AT THE 1<br>ALONG P200, TU<br>PICK UP AND DI  | RAFFIC CIRCLE, YIELD LEFT, PROCEED<br>JRN RIGHT INTO AND ALONG P55, PROC<br>ROP OFF NEXT TO SOUTH COAST TOYO   | T INTO AND ALONG RAY NKONYENI ROAD, PR<br>INTO AND ALONG D2125 WHICH BECOMES PA8<br>EED WITH P55, TURN RIGHT ONTO ROUND ABO<br>FA — RETURN AND TURN LEFT ONTO ROUND –<br>OP OFF ZONE — PICK UP AND DROP OFF AT SU   | 2, PROCEED WITH P482, TURN LEFT INTO AND<br>UT, TURN LEFT TO SOUTH COAST TOYOTA —<br>- ABOUT, TURN RIGHT INTO AND ALONG P55,  |
|      | RETURN JOURN  |  |   |   |
| 12.9 |   | MALAKHE TOWNSHIP GENERALLY ALON<br>82 - 1.6 GAMALAKHE TO SHELLY BEACH  | G THE FORWARD ROUTE IN REVERSE.   |   |
| 12.0 | FORWARD JOU   |  |   |   |
|      | FROM APPROVI<br>AT TRAFFIC, CIF<br>ALONG R620 —<br>ZONE.  | ED TAXI RANK IN GAMALAKHE TOWNSHII<br>ROLE YIELD LEFT, PROCEED TO D2125 W<br>PICK UP AND DROP OFF NEXT TO ST MI  | P, TURN LEFT INTO AND ALONG RAY NKONYEN<br>HICH BECOMES P482, PROCEED WITH P482, CF<br>CHAEL'S — ON — SEA, ABRIE SPIES, ESKOM AN  | ROSS P200 ONTO D202, TURN LEFT INTO AND   |
|      | RETURN JOURN  |  |   |   |
|      | RETURN TO GA  | MALAKHE TOWNSHIP GENERALLY FOLL  | DWING THE FORWARD ROUTE IN REVERSE.   |   |

| ×.    |  |   |  |
|-------|--|---|--|
| 1     |  | transport<br>Department:  | GAZETTE  |
| Yr.   |  | Transport   | LGKZNG48-2023-MAR  |
|       | State - State  | Province of KwaZulu-Natal   | REGION: ALL  |
| 12.10 | KZPRERC27406   | 31 - 1.7 GAMALAKHE TO EXT 3, 7 & 8  |  |
|       | FORWARD JOUR   |   |  |
|       | TRAFFIC CIRCLE<br>PROCEED WITH<br>LEFT INTO AND<br>AVE, TURN LEFT<br>FLAMBOYANT A                                    | E YIELD LEFT, PROCEED INTO AND ALC<br>P200, TURN LEFT INTO AND ALONG BK<br>ALONG WARTSKI DR / ROOSEVELDT S<br>I INTO AND ALONG ALEXANDER AVENI<br>VE, AZALEA ST 9, 93, BAUHANIA AVE 11  | EFT INTO AND ALONG RAY NKONYENI ROAD, PROCEED WITH RAY NKONYENI ROAD, AT<br>NG D2125 WHICH BECOMES P482, PROCEED WITH P482, TURN RIGHT INTO AND ALONG P200,<br>DBBY LOCK, PROCEED TO SHEPSTONE AVENUE - PICK UP AND DROP OFF EN ROUTE — TURN<br>T — PICK UP AND DROP OFF EN ROUTE — TURN RIGHT INTO AND ALONG TEDDER / JELLICOE<br>JE, TURN RIGHT INTO AND ALONG WINGATE AVENUE, TURN RIGHT INTO AND ALONG<br>5, TURN LEFT INTO AND ALONG FIR AVE 10, TURN RIGHT INTO AND ALONG BAUHANIA AVE 45,<br>ICK UP AND DROP OFF EN ROUTE — TURN RIGHT INTO AND ALONG BAUHANIA AVE 45,<br>ICK UP AND DROP OFF EN ROUTE — TURN LEFT TO KWAMASINENGE / EXTENSION 8.   |
|       | RETURN ROUTE   |   |  |
|       |  |   | NG THE FORWARD ROUTE IN REVERSE.   |
| 12.11 |  | 29 - CHARTER SERVICE  |  |
|       | FROM APPROVE   | ED TAXI RANK IN GAMALAKHE TOWNSH  | IIP TO POINTS WITHIN THE PROVINCE OF KWAZULU — NATAL ONLY.   |
|       |  | SETTING DOWN OF PASSENGERS ALC  | NG THE ROUTE.  |
| 12.12 |  | 78 - 1.1 GAMALAKHE TO MARGATE   |  |
|       | FORWARD ROU  | TE  |  |
|       | THE TRAFFIC CI<br>BUSHYVALE RD<br>ROUTE TURN LE<br>LEFT INTO AND<br>PROCEED WITH                                     | RCLE YIELD LEFT, PROCEED INTO AND<br>, TURN LEFT INTO AND ALONG BOBBY<br>EFT INTO AND ALONG LOUIS BOTHA AV<br>ALONG TEDDER AVE, TURN RIGHT INT<br>WARTSKI DR PICK UP AND DROP OFF   | IIP, TURN LEFT INTO AND ALONG RAY NKONYENI RD, PROCEED WITH RAY NKONYENI RD, AT<br>0 ALONG D2125 WHICH BECOMES P482, PROCEED WITH P482, TURN RIGHT INTO AND ALONG<br>LOCK, TURN RIGHT INTO AND ALONG TEDDER AVE AND BACK PICK UP AND DROP OFF EN<br>"E, TURN RIGHT INTO AND ALONG BOBBY LOCK, TURN RIGHT INTO AND ALONG LINKS RD, TURN<br>0 AND ALONG ROOSEVELDT ST, PASS SEASLOPE PICK UP AND DROP OFF AT SEASLOPE<br>NEXT TO MARGATE HOSPITAL AND SHOPRITE CHECKERS - TURR RIGHT INTO AND ALONG<br>PICK N PAY TURN LEFT INTO MARGATE / EMOYENI TAXI RANK.  |
|       | RETURN JOURN   | IEY   |  |
|       | RETURN TO GAI  | MALAKHE TOWNSHIP GENERALLY ALO  | NG THE FORWARD ROUTE IN REVERSE.   |
| 12.13 | KZPRERC27408   | 27 - 1.2 GAMALAKHE TO PORT SHEPST   | ONE / SHELLY BEACH   |
|       | FORWARD ROU  | TE  |  |
|       | WITH R620 PICK<br>OFF NEXT TO PO<br>TURN LEFT INTO<br>SHEPSTONE JU   | UP AND DROP OFF ALONG R620 TURN<br>DRT SHEPSTONE HIGH SCHOOL, PORT<br>O AND ALONG REYNOLDT ST, TURN LE<br>NIOR / SENIOR PRIMARY, SUID NATAL   | TO ST MICHAEL'S USING KNOX GORE RD, TURN LEFT INTO AND ALONG MARINE DR, PROCEED<br>I RIGHT INTO AND ALONG R102, TURN LEFT INTO AND ALONG BAZLEY ST PICK UP AND DROP<br>SHEPSTONE HOSPITAL, HIBISCUS HOSPITAL, TURN RIGHT INTO AND ALONG CONNOR ST,<br>FT INTO AND ALONG DENNIS SHEPSTONE ST PICK UP AND DROP OFF NEXT TO PORT<br>HIGH SCHOOL RETURN AND TURN LEFT INTO AND ALONG RYDER ST PICK UP AND DROP OFF<br>NTO AND ALONG ESCOMBE ST / NELSON MANDELA DR, TURN RIGHT INTO PORT SHEPSTONE   |
|       | RETURN JOURN   | ΙΕΥ   |  |
|       | RETURN TO GAI  | MALAKHE TOWNSHIP GENERALLY ALO  | NG THE FORWARD ROUTE IN REVERSE.   |
| 12.14 | KZPRERC27408   | 76 - 1.3 GAMALAKHE TO PORT SHEPST   | ONE  |
|       | FORWARD ROU  | TE  |  |
|       | EMQOLOMBENI,<br>INTO AND ALON<br>LEFT INTO AND   | NSANGWINI, MADLALA, OKHALWENI, T<br>G L1025 AND BACK TO D916, AT THE TI   | IGHT INTO AND ALONG RAY NKONYENI RD, ( D916) PICK UP AND DROP OFF AT LNKULU,<br>I'HAFENI, QINABOUT, MSIKABA, RETURN AND PROCEED INTO AND ALONG D916, TURN LEFT<br>RAFFIC CIRCLE YIELD LEFT, PROCEED INTO AND ALONG D2125, WHICH BECOMES P482, TURN<br>EN ROUTE TURN RIGHT INTO AND ALONG N2, TURN LEFT INTO AND ALONG MAIN HARDING RD  |
|       | RETURN JOURN   | ΙΕΥ   |  |
|       | RETURN TO GAI  | MALAKHE TOWNSHIP GENERALLY ALO  | NG THE FORWARD ROUTE IN REVERSE.   |
| 12.15 | KZPRERC27409   | 25 - 1.4 GAMALAKHE TO PORT SHEPST   | ONE  |
|       | FORWARD ROU  | TE  |  |
|       | PROCEED TO D<br>ROUTE PROCEE<br>HLANGANANI PF<br>LEFT INTO AND<br>NEXT TO JAI HIN<br>BACK PICK UP A<br>AND ALONG DEI | 2125 WHICH BECOMES P482, PROCEEL<br>D WITH BUSHYVALE RD, TURN LEFT IN<br>IMMARY / MERLEWOOD PRE- PRIMARY,<br>ALONG UMZIMKHULU SUGAR MILL RD<br>ID AND PORT SHEPSTONE SECONDAR<br>IND DROP OFF NEXT TO PORT SHEPST<br>NNIS SHEPSTONE ST - PICK UP AND DF | EFT INTO AND ALONG RAY NKONYENI RD ( D916 ), AT THE TRAFFIC CIRCLE YIELD LEFT,<br>D TO LAMALIA, TURN LEFT INTO AND ALONG BUSHYVALE RD PICK UP AND DROP OFF EN<br>ITO AND ALONG N2 AND BACK PICK UP AND DROP OFF NEXT TO MERLEWOOD SECONDARY,<br>MARBURG SECONDARY, MARBURG PRIMARY, RA ENGAR PRIMARY, JAI HIND PRIMARY TURN<br>(P464), TURN RIGHT INTO AND ALONG PELICAN / ALBERSVILLE RD PICK UP AND DROP OFF<br>Y PROCEED WITH ALBERSVILLE RD, TURN RIGHT INTO AND ALONG MBANGO VALLEY RD AND<br>ONE PRIMARY - TURN RIGHT INTO AND ALONG MEMORIAL / REYNOLDT ST, TURN RIGHT INTO<br>ROP OFF NEXT TO PORT SHEPSTONE JUNIOR / SENIOR PRIMARY, SUID - NATAL HIGH SCHOOL –<br>, PROCEED INTO PORT SHEPSTONE TAXI RANK. |
|       | RETURN JOURN   | IEY   |  |
|       | RETURN TO GAI  | MALAKHE TOWNSHIP GENERALLY ALO  | NG THE FORWARD ROUTE IN REVERSE.   |

|       |  | <b>transport</b><br>Department:<br>Transport   |   | GAZETTE<br>LGKZNG48-2023-MAR   |
|-------|--|--|---|--|
|       | State State  | Province of KwaZulu-Natal  |   | REGION: ALL  |
| 12.16 | KZPRERC27409   | 74 - 1, 5 GAMALAKHE TO MARGATE / IZOTSHA / I   | /UNGU /ST MICHAELS / SHELLY BEACH   |  |
|       | FORWARD ROU  | TE   |   |  |
|       | NSANGWINI, QIN<br>AT MSIKABA, TU<br>ONTO D21251 / F<br>ALONG R620 / M<br>ALONG R620 / M<br>ALONG P196 PIC<br>SHELLY BEACH<br>INTO AND ALON<br>CHECKERS, MAI<br>TURN RIGHT ON | ED TAXI RANK IN GAMALAKHE, TURN RIGHT INIT<br>IABOUT, ESIGEDLENI, KWAXABA, KWAMADLALA<br>RN RIGHT ONTO P55, TURN RIGHT ONTO R620,<br>V482, TURN LEFT ONTO P200 PICK UP AND DRO'<br>ARINE DR, OR ALTERNATIVELY FROM LZOTSH,<br>KUP AND DROP OFF EN ROUTE TURN RIGHT C<br>PICK UP AND DROP OFF OPPOSITE ESKOM, SU<br>G UPLANDS / ERASMUS RD PICK UP AND DROP<br>RGATE PRIVATE HOSPITAL. PROCEED ONTO W<br>TO LINKS RD, TURN LEFT ONTO BOBBY LOCKE<br>T INTO MARGATE / EMOYENI TAXI RANK.   | USING D916, RETURN AND TURN LEFT 1<br>POCEED TO MARGATE / EXT 3, 7 & 8 OF<br>POF EN ROUTE TURN RIGHT ONTO R35<br>PROCEED WITH P200, TURN RIGHT INT<br>NTO R102, TURN LEFT ONTO R620 – PIC<br>RF BAY, ST MICHAEL'S, LVUNGU, MANAB<br>OFF OPPOSITE OLD PRICE AND PRIDE<br>ARTSKI / LAWENSKI DR - TURN LEFT ON                           | NTO AND ALONG L1025 PICK UP COMMUTERS<br>R ALTERNATIVELY FROM D916 PROCEED<br>9 / P55 / LZOTSHA RD, TURN RIGHT INTO AND<br>O AND ALONG N2, TURN LEFT INTO AND<br>K UP AND DROP OFF EN ROUTE PROCEED TO<br>IA TURN LEFT ONTO MARINE DR, TURN RIGHT<br>MARGATE POLICE STATION, PICK N PAY,<br>TO ROOSEVELDT / TEDDER / JELLICOE AVE,                                       |
|       | RETURN JOURN   | EY   |   |  |
|       | RETURN TO GAI<br>D2125 AND D916  | MALAKHE TOWNSHIP GENERALLY ALONG THE F<br>3.   | ORWARD ROUTE IN REVERSE USING M   | AINLY R620, R102, P196, P200 AND P482 /  |
| 12.17 | KZPRERC27413   | 66 - 1.1 GAMALAKHE TO PORT SHEPSTONE   |   |  |
|       | FORWARD JOUF   |  |   |  |
|       | TRAFFIC CIRCLE<br>TURN RIGHT INT<br>L 1025, RETURN<br>UP AND DROP C<br>SKOGHEIM — TI<br>DROP OFF NEX<br>TURN RIGHT INT<br>WATTLE DR, TU<br>ALONG DEEP V/                     | ED TAXI RANK IN GAMALAKHE, TURN LEFT INTO<br>E, YIELD LEFT, PROCEED INTO AND ALONG D21;<br>O AND ALONG RAY NKONYENI ROAD, TURN RIG<br>AND TURN LEFT INTO AND ALONG 0215, WHIG<br>IFF NEXT TO IZOTSHA PRIMARY — PROCEED W<br>JRN LEFT INTO AND ALONG N2 — PICK UP AND<br>I TO HLANGANANI PRIMARY — RETURN TO N2 A<br>O AND ALONG PINE ST — PICK UP AND DROP O<br>RN LEFT INTO AND ALONG PALM DR, N2, PROCE<br>ILE RD — PICK UP AND DROP OFF NEXT TO MA<br>LE RD — PICK UP AND DROP OFF NEXT TO MA<br>PICK UP AND DROP OFF EN ROUTE — PROCE<br>XI RANK | IS OR ALTERNATIVELY, FROM APPROVE<br>INTO AND ALONG 11025 — PICK UP A<br>H BECOMES P482, PROCEED WITH P482<br>ITH P200 — PICK UP AND DROP OFF ALC<br>DROP OFF NEXT TO MERLEWOOD SECC<br>OND TURN LEFT INTO AND ALONG PALM<br>IFF NEXT TO MERLEWOOD PRIMARY AN<br>IED TO MARBURG — PICK UP AND DROF<br>RBURG SECONDARY — RETURN AND TU | D TAXI RANK IN GAMALAKHE TOWNSHIP,<br>AND DROP OFF EN ROUTE — PROCEED WITH<br>, TURN LEFT INTO AND ALONG P200 — PICK<br>)NG P200 EG IZOTSHA, EMNQAMULEZWENI,<br>NDARY — PROCEED WITH N2 — PICK UP AND<br>DR. TURN LEFT INTO AND ALONG WATTLE DR,<br>D MERLEWOOD PRE-PRIMARY — RETURN TO<br>P OFF EN ROUTE — TURN LEFT INTO AND<br>IRN LEFT INTO AND ALONG N2, P196 (MAIN |
|       | RETURN JOURN   | EY   |   |  |
|       | RD TURN RIGHT<br>OFF NEXT TO HI<br>ALONG PINE ST<br>ALONG WATTLE<br>ALONG P200, TU<br>LL 025 PICK UP<br>AND DROP OFF   | ED TAXI RANK IN PORT SHEPSTONE, TURN LEFT<br>INTO AND ALONG N2 — PICK UP AND DROP OF<br>ANGANANI PRIMARY — RETURN INTO AND ALC<br>— PICK UP AND DROP OFF NEXT TO MERLEWO<br>DR, PALM DR, N2, AT MARBURG TURN RIGHT II<br>IRN RIGHT INTO AND ALONG P482, PROCEED TO<br>AND DROP OFF ALONG 1.41025 — RETURN AND<br>ALONG DL 089 — RETURN AND TURN LEFT INTO<br>DROP OFF EN ROUTE   | F NEXT TO MERLEWOOD SECONDARY –<br>ING N2, TURN LEFT INTO AND ALONG PA<br>D PRIMARY AND MERLEWOOD PRE – F<br>ITO AND ALONG P200 – PICK UP AND DI<br>D 2125 / RAY NKONYENI ROAD, TURN RI<br>TURN RIGHT INTO AND ALONG D916, TU   | – PROCEED WITH N2 — PICK UP AND DROP<br>LLM DR, WATTLE OR, TURN RIGHT INTO AND<br>RIMARY, RETURN AND TURN LEFT INTO AND<br>ROP OFF ALONG P200 — PROCEED INTO AND<br>IGHT INTO AND ALONG LL 025, PROCEED WITH<br>IRN LEFT INTO AND ALONG DL 089 — PICK UP   |
| 12.18 | KZPRERC27413   | 66/1 - 1.1 GAMALAKHE TO PORT SHEPSTONE   |   |  |
|       | ALTERNATE RO   | UTE 1  |   |  |
|       | CRESTON COLL<br>TURN RIGHT INT<br>RETURN INTO A<br>AND ALONG DEI<br>SHEPSTONE ST<br>LEFT INTO AND  | ED TAXI RANK IN GAMALAKHE, FOLLOW ROUTE<br>EGE — PICK UP AND DROP OFF ALONG D440 —<br>O AND ALONG RI 02, TURN LEFT INTO AND ALO<br>ND ALONG BAZLEY ST — TURN RIGHT INTO ANI<br>NNIS SHEPSTONE ST — PICK UP AND DROP OFI<br>TURN LEFT INTO AND ALONG VOORTREKKER 3<br>ALONG DENNIS SHEPSTONE ST, TURN LEFT INT<br>EED INTO PORT SHEPSTONE TAXI RANK.  | TURN LEFT INTO AND ALONG MARINE D<br>NG BAZLEY ST PICK UP AND DROP OF<br>0 ALONG CONNOR ST, TURN LEFT INTO /<br>0 NEXT TO PORT SHEPSTONE JUNIOR / 3<br>ST PICK UP AND DROP NEXT TO SUID   | IR PICK UP AND DROP OFF ALONG R620 —<br>F NEXT TO PORT SHEPSTONE HOSPITAL —<br>AND ALONG REYNOLDT ST, TURN LEFT INTO<br>SENIOR PRIMARY — PROCEED WITH DENNIS<br>— NATAL HIGH SCHOOL —RETURN AND TURN   |
|       | RETURN JOURN   | EY   |   |  |
| 12.19 |  | MALAKHE TOWNSHIP GENERALLY ALONG THE F<br>36/2 - 1.1 GAMALAKHE TO PORT SHEPSTONE   | ORWARD ROUTE IN REVERSE.  |  |
| 12.19 | ALTERNATE RO   |  |   |  |
|       | FROM APPROVE<br>WHITE CITY — F<br>EN ROUTE — RE<br>HIND AND PORT   | ED TAXI RANK IN GAMALAKHE, FOLLOW ROUTE<br>ICK UP AND DROP OFF NEXT TO COVENANT CH<br>ETURN TO WHITE CITY, CROSS P464 AND JOIN F<br>SHEPSTONE SECONDARY — PROCEED WITH A<br>D ALONG RYDER ST INTO PORT SHEPSTONE TA  | IURCH — PROCEED INTO AND ALONG S<br>ELICAN ST, TURN RIGHT ONTO ALBERS<br>LBERSVILLE RD, TURN LEFT INTO AND A  | TRELITZIARD ST — PICK UP AND DROP OFF<br>VILLE RD — PICK UP AND DROP OFF NEXT JAI  |
|       |  | ,  |   |  |
|       | FROM APPROVE<br>PICK UP AND DF<br>LEFT INTO AND  | ED TAXI RANK IN GAMALAKHE FOLLOW ROUTE /<br>ROP OFF EN ROUTE — PROCEED WITH DL 014 A<br>ALONG PL 96, TURN LEFT INTO AND ALONG SLI  | ND TURN RIGHT INTO AND ALONG N2   | - PICK UP AND DROP OFF EN ROUTE - TURN   |
|       | RETURN JOURN   |  |   |  |
|       | KETUKN TO GAI  | MALAKHE TOWNSHIP GENERALLY ALONG THE F   | URWARD ROUTE IN REVERSE.  |  |

|       |  | <b>transport</b> Department: Transport Province of KwaZulu-Natal   |   | GAZETTE<br>LGKZNG48-2023-MAR<br>REGION: ALL  |
|-------|--|--|---|--|
| 12.20 | KZPRERC274136  | 66/3 - 1.1 GAMALAKHE TO PORT SHEPSTONE   |   |  |
|       | ALTERNATE RO   | UTE 3  |   |  |
|       | TURN RIGHT INT<br>TO SOUTH COAS<br>LEFT INTO AND<br>TURN LEFT IN<br>NEXT TO RADIO<br>RD, JOIN MITCH<br>SHEPSTONE TA  | ST TOYOTA — RETURN ONTO ROUND — ABO<br>ALONG R620, TURN LEFT INTO AND ALONG U<br>TO AND ALONG ENTERPROSE / LALA RD, TUF<br>SUNNY SOUTH, UGU MUNICIPALITY DISASTE<br>ELL DR, PROCEED INTO AND ALONG DENNIS  | ID ABOUT, TURN LEFT ONTO SOUTH CO<br>UT, TURN RIGHT INTO AND ALONG P55<br>MDONI ST / HAAKON ST / SANDDUNE LN A<br>IN RIGHT INTO AND ALONG RANGE RD, LA<br>R MANAGEMENT CENTRE PROCEED WI  | IAST TOYOTA — PICK UP AND DROP OFF NEXT<br>PICK UP AND DROP OFF EN ROUTE — TURN<br>ND BACK - PICK UP AND DROP OFFEN ROUTE<br>LA RO, ALESUND RD PICK UP AND DROP OFF<br>TH N2, TURN LEFT INTO AND ALONG QUARRY  |
|       | OR   |  |   |  |
|       | ALTERNATIVELY  | (  |   |  |
|       | OFF ALONG LL 0<br>N2 — PICK UP A   | ED TAXI RANK IN GAMALAKHE FOLLOW ROUT<br>125 — TURN RIGHT INTO AND ALONG P55, PR<br>ND DROP OFFEN ROUTE — TURN LEFT INTO<br>G SLIPWAY ST, TURN RIGHT INTO PORT SHE   | OCEED WITH P55 AND TURN LEFT INTO AN<br>AND ALONG MAIN HARDING RD — PICK UF   | ND ALONG P200, TURN RIGHT INTO AND ALONG   |
|       | RETURN JOURN   | IEY  |   |  |
|       | FROM APPROVE   | ED TAXI RANK IN PORT SHEPSTONE RETURN  | TO GAMALAKHE TOWNSHIP GENERALLY A   | ALONG THE FORWARD ROUTE IN REVERSE.  |
| 12.21 | KZPRERC274136  | 66/4 - 1.1 GAMALAKHE TO PORT SHEPSTONE   |   |  |
|       | ALTERNATE RO   | UTE 4  |   |  |
|       | INTO AND ALON<br>AND DROP OFF<br>AND ALONG SEZ<br>INTO AND ALON<br>INTO AND ALON<br>AND ALONG MK,<br>INTO AND ALONG MK,<br>INTO AND ALON<br>R102, TURN RIG<br>PICK UP AND DF<br>PICK UP AND DF | ALONG R620 - TURN LEFT INTO AND ALONG<br>AWARD LN 57, KING HARON RD 5, R620, R102<br>G ABINGDON ST — PICK UP AND DROP OFF I<br>G OLD DURBAN RD OR MGAZI AVENUE, PRO<br>HUHLWA RD / MDONI RD, TURN RIGHT INTO A<br>G COMMERCIAL RD, PROCEED AND TURN LE<br>HT INTO AND ALONG AIKEN ST — PICK UP AN<br>GOP OFF ALONG P464 — PROCEED WITH P46 | D, PROCEED INTO AND ALONG STOTT ST,<br>ENA RD / HARRISON DR, TURN LEFT INTO<br>—PICK UP AND DROP OFF NEXT TO PORT<br>IEXT TO SPAR SUPERMARKET AND ALONG<br>ZEED TO PARK RD OR TURN LEFT INTO AN<br>ND ALONG RETHMAN DR, R102 OR FROM<br>FT INTO AND ALONG R102 — PICK UP AND<br>ID DROP OFF ALONG AIKEN ST — TURN RI<br>4, TURN LEFT ONTO PELICAN ST, TURN RI | TURN LEFT INTO AND ALONG R620 — PICK UP<br>AND ALONG UMDONI RD 7, TURN RIGHT INTO<br>SHEPSTONE COUNTRY CLUB — TURN LEFT<br>G ABINGDON ST - RETURN AND TURN RIGHT<br>ID ALONG MICHWOOD RD, TURN RIGHT INTO<br>RETHMAN DR. PROCEED AND TURN RIGHT<br>D DROP OFF ALONG R102 — PROCEED WITH<br>GHT INTO AND ALONG SHOOTER'S HILL — |
|       | RETURN JOURN   | IEY  |   |  |
|       | FROM PORT SH   | EPSTONE TAXI RANK RETURN TO GAMALAKH   | E TOWNSHIP GENERALLY ALONG THE FO   | RWARD ROUTE IN REVERSE.  |
| 12.22 | KZPRERC274136  | 66/5 - 1.1 GAMALAKHE TO PORT SHEPSTONE   |   |  |
|       | ALTERNATE RO   | UTE 5  |   |  |
|       | PROCEED WITH<br>P196, TURN LEF<br>TURN LEFT INTO<br>ALONG CRESCE   | T INTO AND ALONG PROTEA ST, CROSS P464<br>O AND ALONG OCEAN VIEW TO RA ENGAR PR<br>ENT ST, CROSS P464, TURN LEFT INTO AND A  | FREEWAY AT MARBURG, TURN LEFT INTO<br>, PROCEED INTO AND ALONG DAIRY ST, T<br>IMARY — PICK UP AND DROP OFF EN ROL<br>ONG DEEP VALE RD / ANDREASON ST —  | ) AND ALONG N2, TURN LEFT INTO AND ALONG<br>'URN RIGHT INTO AND ALONG FRIESLAND DR,  |
|       | RETURN JOURN   | IEY  |   |  |
|       | RETURN TO GAI  | MALAKHE TOWNSHIP GENERALLY ALONG TH  | E FORWARD ROUTE IN REVERSE.   |  |
| 12.23 |  | 93 - 1.4 GAMALAKHE TO MARGATE  |   |  |
|       | ALTERNATE RO   | UTE 1  |   |  |
|       | FORWARD JOUF   | RNEY   |   |  |
|       | TURN LEFT INTO<br>KWAMADLALA –<br>INTO AND ALON<br>ALONG R620, TU<br>TO PAVILLION A<br>FROM APPROVE<br>BUCKINGHAM R  | G L1025 — PICK UP AND DROP OFF EN ROUT<br>JRN LEFT INTO AND ALONG MARINE DR — TU<br>ND MARGATE POLICE STATION — TURN LEF'<br>ED TAXI RANK IN GAMALAKHE, FOLLOW ROU'<br>D, TURN LEFT INTO AND ALONG MITCHELL ()   | F AT GUGULETHU, SANGWENI, OKHALWEJ<br>3, A2409, A2410 AND A2413, RETURN AND F<br>E PROCEED AND TURN RIGHT INTO AND A<br>RN RIGHT INTO AND ALONG UPLANDS / EI<br>I INTO AND ALONG R620, TURN LEFT INTO<br>E AS PER 1.4 ABOVE UP TO P55 (SOUTH C<br>SREY / QUEEN ST, TURN RIGHT INTO AND  | NI, ENSANGWINI, EMQOLOMBENI, AND<br>PROCEED INTO AND ALONG D916, TURN LEFT<br>LONG P55, R620 PICK UP AND DROP OFF<br>RASMUS ST—PICK UP AND DROP OFF NEXT<br>EMOYENI TAXI RANK OR ALTERNATIVELY<br>JOAST MALL ), TURN RIGHT INTO AND ALONG  |
|       | RETURN JOURN   | IEY  |   |  |
|       | RETURN TO GAN  | MALAKHE GENERALLY ALONG THE FORWARI  | ) ROUTE IN REVERSE.   |  |
|       |  |  |   |  |

|       |  | <b>transport</b> Department: Transport Province of KwaZulu-Natal  | GAZETTE<br>LGKZNG48-2023-MAR<br>REGION: ALL  |
|-------|--|---|--|
| 12.24 | KZPRERC27424   | 93/2 - 1.4 GAMALAKHE TO MARGATE   |  |
|       | ALTERNATE RO   | UTE 3   |  |
|       | FORWARD JOU  | RNEY  |  |
|       | LEFT INTO AND<br>PICK UP AND DF<br>AND ALONG BO<br>LEFT INTO AND<br>SEASLOPE, MAH<br>AND ALONG HAI<br>AND ALONG STEYNS<br>RIGHT INTO AND<br>INTO AND ALON<br>TURN LEFT INTO<br>29, RIDGE RD 9,<br>R620 — PICK UF                 | ALONG WINGATE AVE, TURN RIGHT INTO AN<br>KOP OFF EN ROUTE — TURN LEFT INTO AND<br>VZAIER ST 20, TURN RIGHT INTO AND ALONG<br>ALONG LOUIS BOTHA 8 TO LEONARD RD 53,<br>IGATE SPORT'S SCHOOL — TURN LEFT INTO<br>ROURT ST, TURN LEFT INTO AND ALONG KI<br>RD, PROCEED TO MOURANTE RD, TURN RIG<br>J ALONG WARTSKI / LAWENSKI DR 63, TURN<br>G TURNBULL RD — PICK UP AND DROP OFF<br>J AND ALONG MARINE DR OR ALTERNATIVEL<br>1, TURN LEFT INTO AND ALONG CHURCHILL<br>AND DROP OFF NEXT TO PICK N PAY — TUF   | E AS PER ROUTE 1.4 ABOVE UP TO LAMALIA, TURN RIGHT INTO AND ALONG P200, TURN<br>D ALONG ALEXANDER AVE, TURN RIGHT INTO AND ALONG ULLICOE / TEDDER AVE —<br>ALONG PETER RD, TURN RIGHT INTO AND ALONG CHRISTOPHER RD, TURN RIGHT INTO<br>FREDERICK RD 79, 49, 26, TURN LEFT INTO AND ALONG VAN RIEBECK ST 51, 94, TURN<br>TURN LEFT INTO AND ALONG SHEPSTONE AVE — PICK UP AND DROP OFF NEXT TO<br>NND ALONG LAWENSKI DR, TURN RIGHT INTO AND ALONG O'RELLY RD, TURN LEFT INTO<br>NUGER RD, TURN LEFT INTO AND LONG BROWN'S RD, AND BACK TURN RIGHT INTO AND<br>HT INTO AND ALONG HARCOURT ST, TURN RIGHT INTO AND ALONG O'RELLY RD, TURN RIGHT<br>INTO AND ALONG WINDSOR AVE 1 TO ELGIN PL. CARLISE CRESC, TURN RIGHT<br>INTO AND ALONG WINDSOR AVE 1 TO ELGIN PL. CARLISE CRESC, TURN RIGHT<br>IN ROUTE — CROSS RE20 AND JOIN NATIONAL RD 197, 185 TO MARINE DR 197, 160,<br>Y TURN LEFT INTO AND ALONG HOMESTEAD RD, TURN LEFT INTO AND ALONG ASTOR LN<br>RO (TURN LEFT INTO AND ALONG BROMUS RD 5, 45, TURN LEFT INTO AND ALONG<br>N LEFT INTO AND ALONG BRASMUS RD 5, 45, TURN LEFT INTO AND ALONG<br>N LEFT INTO AND ALONG RANK.  |
|       | RETURN ROUTE   |   |  |
| 12.25 |  | MALAKHE GENERALLY ALONG THE FORWAR<br>33/3 - 1.4 GAMALAKHE TO MARGATE   | PROUTE IN REVERSE.   |
| 12.25 |  |   |  |
|       | ALTERNATE RO   |   |  |
|       | INTO AND ALON<br>PROCEED WITH<br>LOCK, TURN LE<br>ONTO QUARRY<br>R620 — PICK UF<br>UPLANDS / ERA<br>PICK UP AND DF   | G P520, TURN RIGHT INTO AND ALONG D337<br>MZOBE RD, TURN LEFT INTO AND ALONG D3<br>TONTO LINKS RD / TEDDER AVE, PROCEED<br>RD — PICK UP AND DROP OFF AT EXTENSIO<br>AND DROP OFF ALONG R620 - TURN LEFT II<br>SMUS RD — PICK UP AND DROP OFF NEXT T<br>ROP OFF NEXT TO PICK N PAY — TURN LEFT   | E AS PER ROUTE 1.4 UP TO LAMALIA, TURN RIGHT INTO AND ALONG P200, TURN RIGHT<br>PROCEED TO MZOBE RD — PICK UP AND DROP OFF EN ROUTE — RETURN AND<br>37 / P520, TURN RIGHT INTO AND ALONG P200, TURN LEFT INTO AND ALONG BOBBY<br>AND TURN LEFT ONTO ALEXANDER AVE, TURN RIGHT ONTO WINGATE AVE, TURN LEFT<br>18 — RETURN AND TURN LEFT INTO AND ALONG SEASLOPE RD, TURN RIGHT ONTO<br>TO AND ALONG MARINE DR— PICK UP AND DROP OFF EN ROUTE — TURN RIGHT ONTO<br>D PAVILLION AND MARGATE POLICE STATION — TURN LEFT INTO AND ALONG R620 —<br>NTO EMOYENI TAXI RANK.  |
|       | RETURN JOURN   | EY  |  |
| 12.26 |  | 3 & 7, KWANOSITHA AND GAMALAKHE GENI<br>33/4 - 1.4 GAMALAKHE TO MARGATE   | RALLY ALONG THE FORWARD ROUTE IN REVERSE.  |
| 12.20 |  |   |  |
|       | ALTERNATE RO   |   |  |
|       | LUSTRE PLATIN<br>PIONEER RD, TU<br>CRANE RD, TUR<br>SETTLERS RD, F<br>TO CHIDDINGST  | THE TAXI RANK, FOLLOW ROUTE AS PER 1.4<br>G, EZINSIMBINI, AND CHRISTIAN COLLEGE TI<br>IRN LEFT INTO AND ALONG JULIA RD, TURN<br>N LEFT INTO AND ALONG CAPTAIN DAVIES R<br>RETURN TO CAPTAIN DAVIES RD, TURN RIGF<br>ONE RD, RETURN TO PIONEER RD, TURN L  | JP TO LAMALIA, TURN RIGHT ONTO AND ALONG P200, PICK UP AND DROP OFF NEXT TO<br>IRN LEFT INTO AND ALONG PIONEER RD / TOMLEY RD / KEMBLE RD, PROCEED TO<br>RIGHT INTO AND ALONG CHARLES ADAMS RD, TURN LEFT INTO AND ALONG JOHN<br>), TURN RIGHT INTO AND ALONG HALSTERD RD, TURN LEFT INTO AND ALONG<br>T INTO AND ALONG JOHN CAVE RD — PICK UP AND DROP OFF EN ROUTE — PROCEED<br>T INTO AND ALONG P35 - PICK UP AND DROP OFF EN ROUTE - PROCEED AND TURN<br>R620 / MARINE DR. PROCEED TO MARGATE TAXI RANK.   |
|       | RETURN JOURN   | EY  |  |
| 10.57 |  | MALAKHE GENERALLY ALONG THE FORWAR  | ) ROUTE IN REVERSE.  |
| 12.27 |  | 91 - 1.2 GAMALAKHE TO PORT SHEPSTONE  |  |
|       | FORWARD JOUR   |   |  |
|       | ROUTE PROCEL<br>AND ALONG QU<br>AND DROP OFF<br>FREEWAY AT M<br>TURN RIGHT INT<br>ALONG WINGAT<br>AND DROP OFF<br>MIDDLE SCHOO<br>WARTSKI DR —<br>OFF NEXT TO M<br>ROUTE – TURN<br>OFF NEXT TO S<br>— PROCEED WI<br>AND DROP OFF | ED TO MZOBE RD, TURN LEFT INTO AND ALO<br>ARRY RD (EXTENSION 8) — PICK UP AND DF<br>EN ROUTE — RETURN AND PROCEED WITH<br>ARBURG, TURN LEFT INTO AND ALONG N2, P<br>TO PORT SHEPSTONE TAXI RANK OR ALTERI<br>E AVENUE, TURN LEFT INTO AND ALONG AL<br>EN ROUTE — TURN LEFT INTO AND ALONG AL<br>L — TURN LEFT INTO AND ALONG GOUIS BOT<br>PICK UP AND DROP OFF NEXT TO SEASIOPE<br>ARGATE POLICE STATION AND PAVILLION —<br>RIGHT INTO AND ALONG RE20 — PICK UP AN<br>DUTH COAST TOYOTA — RETURN AND TURN<br>TH P55, TURN LEFT INTO AND ALONG R620 —<br>NEXT TO PICK N PAY — TURN LEFT INTO AND | ITO AND ALONG RAY NKONYENI ROAD / S MAVUNDLA RD — PICK UP AND DROP OFF EN<br>[G D337, P520, P200, TURN RIGHT INTO AND ALONG WINGATE AVENUE, TURN LEFT INTO<br>DP OFF EN ROUTE — RETURN AND TURN LEFT INTO AND ALONG QUARRY RD — PICK UP<br>JUARRY RD, TURN LEFT INTO AND ALONG SEASLOPE RD / WINGATE AVENUE / R61, EXIT<br>96 — PICK UP AND DROP OFF ALONG P196 — TURN LEFT INTO AND ALONG SLIPWAY ST,<br>ATIVELY FOLLOW ROUTE AS PER 1.2 ABOVE UP TO QUARRY RD, TURN RIGHT INTO AND<br>XANDER AVENUE, TURN RIGHT INTO AND ALONG JELLICOE / TEDDER AVENUE PICK UP<br>00SEVELDT ST / CHRISTOPHER ST / LIONEL ST — PICK UP AND DROP OFF NEXT TO<br>HA AVENUE, TURN RIGHT INTO AND ALONG WARTSKI / LAWENSKI DR, PROCEED WITH<br>MARGATE HOSPITAL, CHECKERS — PROCEED TO ERASMUS ST — PICK UP AND DROP<br>URN LEFT INTO AND ALONG UPLANDS RD, MARINE DR— PICK UP AND DROP OFF EN<br>D DROP OFF ALONG R620 — TURN LEFT INTO AND ALONG P55 — PICK UP AND DROP OFF NEXT<br>PICK UP AND DROP OFF ALONG R620 — TURN RIGHT INTO AND ALONG R102 — PICK UP<br>AND DROP OFF ALONG R620 — TURN RIGHT INTO AND ALONG R05 — PICK UP AND DROP<br>OGLONG AIKEN ST — PICK UP AND DROP OFF NEXT TO SOUTH COAST MALL<br>.PICK UP AND DROP OFF ALONG R620 — TURN RIGHT INTO AND ALONG R102 — PICK UP<br>AND DROP OFF ALONG R620 — TURN RIGHT INTO AND ALONG R102 — PICK UP<br>AND DROP OFF ALONG R620 — TURN RIGHT INTO AND ALONG R102 — PICK UP<br>AND DROP OFF ALONG R620 — TURN RIGHT INTO AND ALONG R102 — PICK UP<br>AND DROP OFF ALONG R620 — TURN RIGHT INTO AND ALONG R102 — PICK UP<br>ALONG AIKEN ST — PICK UP AND DROP OFF NEXT TO PORT SHEPSTONE TAXI<br>N MANDELA DR, TURN RIGHT INTO AND ALONG RYDER ST INTO PORT SHEPSTONE TAXI |

|       |   | <b>transport</b> Department: Transport Province of KwaZulu-Natal   | GAZETTE<br>LGKZNG48-2023-MAR<br>REGION: ALL   |
|-------|---|--|---|
| 12.28 | KZPRERC27426  | 39 - 1.2 PORT SHEPSTONE TO GAMALAKHE   |   |
|       | RETURN JOURN  | EY   |   |
|       | SHELLY BEACH<br>SLIPWAY ST, TL<br>PICK UP AND DI<br>RIGHT INTO ANI<br>UP AND DROP C<br>— TURN LEFT II<br>POLICE STATIO<br>ALONG TEDDEF<br>LEFT INTO AND<br>OR ALTERNATIN<br>EXT 7, TURN RIC   | ST MICHAEL'S, UVONGO, MANABA, MARGATE, MJ<br>IRN LEFT INTO AND ALONG NELSON MANDELA DF<br>SOP OFF ALONG R102 — TURN LEFT INTO AND ALC<br>D ALONG P55 — PICK UP AND DROP OFF NEXT TO<br>SOUTH COAST MALL — TURN RIGHT INTO A<br>ITO AND ALONG MARINE DR, TURN RIGHT INTO A<br>N, PAVILLION — PROCEED TO WARTSKI/ LAWENS<br>I/ JELLICOE AVENUE, TURN LEFT INTO AND ALONG<br>ALONG QUARRY RD PICK UP AND DROP OFF NEX<br>YELY FROM P/SHEPSTONE T/RANK TURN RIGHT O<br>SHT ONTO SEASLOPES / QUARRY RD, PICK UP AN<br>PROCEED INTO AND ALONG P200, TURN RIGHT I   | MUTERS HEADING TO OSLO BEACH, SOUTH COAST MALL, SOUTH COAST TOYOTA,<br>RGATE EXT 3, 7 & 8 KWANOSITHA AND GAMALAKHE, TURN LEFT INTO AND ALONG<br>K, TURN RIGHT INTO AND ALONG AIKEN ST, TURN RIGHT INTO AND ALONG R102 —<br>NG R620, PROCEED WITH R620 — PICK UP AND DROP OFF ALONG R620 — TURN<br>SOUTH COAST TOYOTA — RETURN AND TURN RIGHT INTO AND ALONG P52 - PICK<br>INTO AND ALONG R620, PROCEED WITH R620 PICK UP AND DROP OFF ALONG R620<br>ND ALONG R620, PROCEED WITH R620 PICK UP AND DROP OFF NEXT TO MARGATE<br>KI DR, TURN LEFT INTO AND ALONG ROOSEVELDT ST, TURN RIGHT INTO AND<br>G ALEXANDER AVENUE, TURN RIGHT INTO AND ALONG WINGATE AVENUE,<br>TO MAIN HARDING RD, TURN RIGHT INTO AND ALONG WINGATE AVENUE<br>NTO MAIN HARDING RD, TURN RIGHT ONTO WINGATE RD, RETURN TO PORT<br>NTO AND ALONG P520 / D337, PROCEED TO MZOBE AND S MAVUNDLA RD INTO   |
| 12.29 | KZPRERC27427  | 38 - 1.3 GAMALAKHE TO PORT SHEPSTONE   |   |
|       | FORWARD JOU   | RNEY   |   |
| 12.30 | PROCEED TO D<br>AVENUE / QUAF<br>JOIN R61, EXIT I<br>—TURN LEFT IN<br>GAMALAKHE, F(<br>ALONG ALEXAM<br>AVENUE — TURI<br>I (WARTSKI DR-<br>DROP OFF NEX<br>SHOPRITE, PRIC<br>DR — TURN RIC<br>TRADE DEPOT,<br>ALONG PEPOT,<br>RETURN AND TI<br>PROCEED WITH<br>INTO AND ALON<br>BAZLEY ST — P<br>DENNIS SHEPS<br>WITH RYDER ST | 2125 WHICH BECOMES P482, PROCEED TO LAMAL<br>RY RD — PICK UP AND DROP OFF AT EXTENSION<br>REEWAY AT MARBURG, TURN LEFT INTO AND AL<br>TO AND ALONG SLIPWAY RD TURN RIGHT INTO P<br>DLLOW ROUTE AS PER 1.3 ABOVE UP TO QUARRY<br>DER AVENUE, TURN RIGHT INTO AND ALONG JELI<br>N RIGHT INTO AND ALONG LINKS RD, TURN LEFT I<br>PICK UP AND DROP OFF AT SEASLOPE / MARGAT<br>TO MARGATE POLICE STATION / PAVILION — TU<br>E AND PRIDE — TURN LEFT INTO AND ALONG MK<br>HT INTO AND ALONG R620, PROCEED WITH R620<br>BIRD PARK, UVONGO, ST MICHAEL - ON — SEA, AI<br>NI LEFT ONTO ROUND ABOUT, TURN RIGHT II<br>P55, TURN LEFT INTO AND ALONG R620 — PICK L<br>G BAZLEY ST — PICK UP AND DROP OFF NEXTTC<br>G BAZLEY ST — PICK UP AND DROP OFF NEXTTC<br>ICK UP AND DROP OFF ALONG BAZLEY ST — TUR  | ND ALONG RAY NKONYENI ROAD, PROCEED TO TRAFFIC CIRCLE, YIELD LEFT,<br>IA, TURN RIGHT INTO AND ALONG P200, TURN LEFT INTO AND ALONG WINGATE<br>8 — RETURN AND TURN LEFT INTO AND ALONG WINGATE AVENUE / SEASLOPE RD,<br>ONG NZ, TURN RIGHT INTO AND ALONG P106 — PICK UP AND DROP OFF EN ROUTE<br>ORT SHEPSTONE TAXI RANK OR ALTERNATIVELY FROM APPROVED TAXI RANK IN<br>RD, TURN RIGHT INTO AND ALONG P106 — PICK UP AND DROP OFF EN ROUTE<br>ORT SHEPSTONE TAXI RANK OR ALTERNATIVELY FROM APPROVED TAXI RANK IN<br>RD, TURN RIGHT INTO AND ALONG WINGATE AVENUE, TURN LEFT INTO AND<br>LICCE / TEDDER AVENUE — PICK UP AND DROP OFF ALONG JELLICOE / TEDDER<br>RTO AND ALONG BOBBY LOCK, LOUIS BOTHA AVENUE, TURN RIGHT INTO LAWENSKI<br>TE HOSPITAL / CHECKERS — PROCEED INTO AND ALONG ERASMUS RD PICK UP AND<br>RN LEFT INTO AND ALONG UPLANDS RD — PICK UP AND DROP OFF NEXT TO<br>RINE DR, PROCEED WITH MARINE DR — PICK UP AND DROP OFF ALONG MARINE<br>PICK UP AND DROP OFF ALONG R620 IE CROSSROADS, SPAR SUPERMARKET,<br>SRIE SPIES, ESKOM, SHELLY BEACH, PROCEED WITH R620, TURN LEFT INTO AND<br>TH COAST TOYOTA — PICK UP AND DROP OFF NEXT TO SOUTH COAST MALL —<br>JP AND DROP OFF ALONG R620 — TURN RIGHT INTO AND ALONG R102, TURN LEFT<br>PORT SHEPSTONE HOSPITAL — RETURN AND TURN LEFT INTO AND ALONG<br>M LEFT INTO AND ALONG CONNOR /M CARTHUR ST, TURN RIGHT INTO AND ALONG<br>M LEFT INTO AND ALONG CONNOR /M CARTHUR ST, TURN RIGHT INTO AND ALONG<br>M LEFT INTO AND ALONG CONNOR /M CARTHUR ST, TURN RIGHT INTO AND ALONG<br>M LEFT INTO AND DROP OFF NEXT TO SHOPRITE AND TOTAL GARAGE PROCEED |
| 12.30 |   |  |   |
|       | UP AND DROP O<br>INTO AND ALON<br>ALONG MARINE  | ED TAXI RANK IN GAMALAKHE TURN RIGHT INTO A<br>DF EN ROUTE — RETURN AND LEFT INTO AND AL<br>G D202, TURN RIGHT INTO AND ALONG R620, PRC<br>DR— PICK UP AND DROP OFF EN ROUTE — TURN  | ND ALONG RAY NKONYENI RD, L1025 — PICK<br>ONG D2125, TURN LEFT INTO AND ALONG D2125, PROCEED TO P482, PROCEED<br>CEED WITH R620 — PICK UP AND DROP OFF ALONG R620 —TURN LEFT INTO AND<br>I RIGHT INTO AND ALONG UPLANDS / ERASMUS ST PICK UP AND DROP OFF NEXT<br>P OFF NEXT TO PICK N PAY - TURN LEFT INTO AND ALONG R620 INTO MARGATE   |
|       | RETURN JOURN  | IEY  |   |
|       | RETURN TO GA  | MALAKHE TOWNSHIP GENERALLY ALONG THE FO  | RWARD ROUTE IN REVERSE.   |
| 12.31 | KZPRERC27429  | 34 - 1.8 GAMALAKHE TO MARGATE BY WAY OF PO   | RT SHEPSTONE  |
|       | FORWARD JOU   | RNEY   |   |
|       | P200 — PICK UP<br>ONTO MARINE I<br>P196/ MAIN HAR<br>ONTO RYDER S<br>BAZLEY ST - PIC<br>PICK UP & DROU<br>OPPOSITE ZEB/<br>RIGHT ONTO PE<br>MOTORS ETC -<br>SOUTH COAST<br>& DROP OFF AT<br>ENKONGWENI,<br>RD, PROCEED C<br>TO ALEX&ER RI<br>COMMUTERS A<br>AVE 10 — PICK<br>FLAMBOYANT                                       | * & DROP OFF AT LZOTSHA, EMNQAMULEZWENI (C)<br>DING RD/ NELSON M&ELA DR - PICK UP & DROP C<br>TREET, TURN RIGHT ONTO DENNIS SHEPSTONE/<br>VIC UP & DROP OFF OPPOSITE OGWINI WATER SUI<br>P OFF OPPOSITE BATTERY CENTRE - RETURN TO<br>AUGU REGIONAL OFFICE, NASH SERVICE STATT<br>FILTET ONTO ROUND - ABOUT, PROCEED T<br>PICK UP & DROP OFF OPPOSITE SOUTH COAST TI<br>MALL PICK UP & DROP OFF ZONE - PICK UP & DROP<br>SHELLY BEACH, OPPOSITE SACH, SURP CAU<br>SHELLY BEACH, OPPOSITE SIDH COAST TI<br>VICK NUP & DROP OFF ZONE - PICK UP & DROP<br>O, TURN LEFT ONTO MARINE DR PICK UP & DROP C<br>INTO WARTSKI/ LAWENSKI DR, TURN LEFT ONTO<br>N, TURN RIGHT ONTO WIND ATE AVE/ SEASLOPE R<br>F KWAMASINENGE SETTLEMENT - RETURN TO WI<br>JP & DROP OFF COMMUTERS EN ROUTE — TURN<br>VE 3, WATTLE RD, FIR AVE, TURN RIGHT ONTO BA | EFT ONTO D916, TURN LEFT ONTO D2125 WHICH BECOMES P482, TURN LEFT ONTO<br>R ALTERNATIVELY TURN RIGHT ONTO D440 TO CRESTON COLLEGE, TURN LEFT<br>1 ONTO N2 AT MARBURG - PICK UP & DROP OFF AT MARBURG - TURN LEFT ONTO<br>IFF OPPOSITE BATES, MARBURG CLINIC, BP GARAGE, TAJ HOTEL - TURN RIGHT<br>MITCHELL DR, TURN LEFT ONTO ARTHUR ST/ CONNOR ST, TURN RIGHT ONTO<br>PPLY, HIBISCUS & PORT SHEPSTONE HOSPITAL, TURN LEFT ONTO COOLEY ST -<br>BAZLEY ST, TURN RIGHT ONTO R102, TURN LEFT ONTO R620 - PICK UP & DROP OFF<br>ON, MAC DONALD FARM, DAWN VIEW, BEACH TERMINUS, MYOLA, DR INN - TURN<br>10 SOUTH COAST TOYOTA, BMW, HINO, PG GLASS, SIGNL&, MIDAS, GENERAL<br>DYOTA - RETURN TO ROUND - ABOUT, TURN RIGHT ONTO P55 - TURN LEFT ONTO<br>10 SOUTH COAST TOYOTA, BMW, HINO, PG GLASS, SIGNL&, MIDAS, GENERAL<br>DYOTA - RETURN TO ROUND - ABOUT, TURN RIGHT ONTO P55 - TURN LEFT ONTO<br>10 PGF - RETURN & TURN LEFT ONTO DP55, TURN RIGHT ONTO MARINE DR - PICK UP<br>11 MICHAEL'S ON SEA, SPAR SUPERMARKET, UVONGO BIRD PARK, MANABA,<br>14F IN MARGATE TOWN TURN RIGHT ONTO JELLICOF/ TEDDER ST, PROCEED STRAIGHT<br>D, TURN LEFT ONTO S/ QUARRY RD - PICK UP & DROP OFF<br>14GATA AVE, CORSS WINGATE AVE ONTO BAUHANIA AVE 45, TURN LEFT ONTO FIR<br>14FT ONTO BAUHANIA AVE 15, TURN LEFT ONTO AZLAES ST, 9, 39, LEFT ONTO<br>14FT ONTO BAUHANIA AVE 15, TURN LEFT ONTO AZLAES ST, 9, 39, LEFT ONTO<br>14FT ONTO BAUHANIA AVE 15, TURN LEFT ONTO ALEX&ER RD,<br>14FT NTO BAUHANIA AVE 15, TURN LEFT ONTO ALEX&ER RD,<br>14FT NTO LOUIS BOTHA AV  |



transport Department: Transport

GAZETTE LGKZNG48-2023-MAR

**REGION: ALL** 

12.32 KZPRERC2743032 - 1.6 GAMALAKHE TO PORT SHEPSTONE

FORWARD JOURNEY

FORWARD JOUNNET FROM APPROVED TAXI RANK IN GAMALAKHE, MARGATE GAMALAKHE TAXIS PROCEED TO MARGATE USING ANY APPROVED ROUTE TO MARGATE & FROM APRGATE, MARGATE - GAMALAKHE TAXI ASSOCIATION'S TAXIS, PICK UP PASSENGERS FROM MARGATE TOWN USING MARINE DR, TURN RIGHT ONTO UPL&S / ERASMUS RD - PICK UP COMMUTERS OPPOSITE PRICE & PRIDE, SHOPRITE, MARGATE POLICE STATION, PROCEED TO WARTSKI DRIVE - PICK UP & DROP OFF NEXT TO PICK N PAY, - TURN LEFT INTO ROSEVLIDT ST, TURN RIGHT INTO & ALONG TEDDER/ JELLICOE AVE, TURN LEFT INTO & ALONG ALEX&ER AVE - PICK UP & DROP OFF EN ROUTE - TURN RIGHT INTO & ALONG SEASLOPES / WINGATE AVE, TURN LEFT INTO & ALONG GUARRY RD, PROCEED TO EXT & PICKUP & DROP OFF EN ROUTE - TURN RIGHT INTO & ALONG SEASLOPES / WINGATE AVE, TURN LEFT INTO & ALONG GUARRY RD, PROCEED TO EXT & PICKUP & DROP OFF EN ROUTE - TURN RIGHT INTO & ALONG SEASLOPES / WINGATE AVE, TURN LEFT INTO & ALONG GUARRY RD, PROCEED TO EXT & PICKUP & DROP OFF EN ROUTE - TURN RIGHT INTO & ALONG GROUND, RETURN STILL USING QUARRY RD, TURN RIGHT INTO & ALONG WINGATE AVE, TURN RIGHT INTO & ALONG BOBBY LOCK, TURN RIGHT INTO & ALONG JELLICOE / TEDDER AVE TURN RIGHT INTO & ALONG LOUIS BOTHA AVE, TURN RIGHT INTO & ALONG BOBBY LOCK, TURN RIGHT INTO & ALONG JELLICOE / TEDDER AVE TURN RIGHT INTO & ALONG ROSSEVELDT ST, PROCEED INTO & ALONG WARTSKI DR PICK UP & DROP OFF NEXT TO SEASLOPES, MARGATE HOSPITAL, SHOPRITE, PROCEED TO ERASMUS ST, TURN LEFT INTO & ALONG MARINE DR TURN RIGHT INTO & ALONG R620 - PICK UP & DROP OFF ALONG R620 TURN RIGHT ONTO R102, TURN LEFT INTO & ALONG MARINE DR TURN RIGHT INTO & ALONG REYNOLDT ST, THENESTIONE / HIBISCUS HOSPITAL, UGU WATER SUPPLY - TURN RIGHT INTO & ALONG MARINE DR TURN RIGHT INTO & ALONG REYNOLDT ST, THENESTIONE / HIBISCUS HOSPITAL, UGU WATER SUPPLY - TURN RIGHT INTO & ALONG CONNOR ST, TURN LEFT INTO & ALONG REYNOLDT ST, THENESTIONE ST, TURN LEFT INTO & ALONG RYDER ST, TURN LEFT INTO & ALONG REYNOLDT ST, TURN LEFT INTO & ALONG REYNOLDT ST, TURN LEFT INTO & ALONG REYNOLDT ST, TURN LEFT INTO &

| <b>x</b>        |  |  |   |  |  |  |
|-----------------|--|--|---|--|--|--|
|                 | transport transport  |  | GAZETTE   |  |  |  |
| 9               | Department:<br>Transport   |  | LGKZNG48-2023-MAR   |  |  |  |
| 4               | Province of KwaZulu-Natal  |  | REGION: ALL   |  |  |  |
| 1)              | Application Number: APP0151228   | 2)   | Gazette Number: LGKZNG48-2023-MAR   |  |  |  |
| 3)              | Applicant: BC NJAKAZI<br>ID NO. 8602275688088<br>Association: GAMALAKHE TAXI OWNERS ASSOCIATION  | 4)   | Applicant Address:<br>LOT 440 RAY NKONYENI ROAD<br>GAMALAKHE LOCATION<br>WARD 05  |  |  |  |
| 5)              | Existing Licence Holder: NOT APPLICABLE<br>ID NO. NOT APPLICABLE   | 6)   | 4240<br>Existing Licence Holder Address:<br>NOT APPLICABLE  |  |  |  |
| 7)<br>9)<br>11) | Type of application: NEW OPERATING LICENCE<br>Vehicle Type: MINIBUS<br>Region: UGU-OGWINI  | 8)<br>10)  | <b>Operating Licence Number:</b> NOTAVAILABLE<br>1 X 15 (SEATED) + 0 (STANDING)   |  |  |  |
| 12.1            | 2206EX22067A00055114 - GAMALAKHE TO PORT SHEPSTONE VIA SHE   | LLY BEACH R  | OUTE DESRIPTION:  |  |  |  |
|                 | FROM GAMALAKHE TOWNSHIP, OUR TAXIS PROCEED STRAIGHT TO S<br>PROCEED TO R620, TURN RIGHT ONTO R012, TURN LEFT ONTO BAZLI<br>SHEPSTONE STREET AND BACK, TURN LEFT ONTO RYDER STREET. T<br>LEFT ONTO MBANGO VALLEY AND BACK, TURN LEFT ONTO ALBERVIL<br>ROAD, TURN RIGHT ONTO N2 AND BACK TO R102, TURN LEFT ONTO R<br>STREET OR STRAIGHT TO AIKEN STREET, TURN RIGHT ONTO R102/ N<br>ABOVE.<br>STOPPING POINTS.  | EY STREET, T<br>TURN LEFT ON<br>LE ROAD, TUI<br>IAIN HARDING<br>12,TURN LEFT   | URN RIGHT ONTO REYNOLD STREET, TURN LEFT ONTO DENNIS<br>NTO BAZLEY STREET, TURN LEFT ONTO REYNOLD STREET, TURN<br>RN LEFT ONTO UMZIMKHULU SUGAR MILL ROAD /OLD DURBAN<br>I THROUGH ESCOMBE STREET, TURN RIGHT ONTO REYNOLD<br>ONTO R620 BACK TO GAMALAKHE USING THE ROUTE MENTIONED   |  |  |  |
|                 | FROM GAMALAKHE TOWNSHIP, INKULU, EMQOLOMBENI, QINABOUT,<br>PASSENGERS IN THE FOLLOWING AREA: ST MICHAELS, SURF BAY, M<br>DRIVE IN NASH SERVICE STATION, ESAVIDI TECHNICAL COLLEGE, ZE<br>SHEPSTONE PROVINCIAL HOSPITAL, PORT SHEPSTONE POST OFFICI<br>SCHOOL, PORT SHEPSTONE JUNIOR PRIMARY, PORT SHEPSTONE SE<br>SHEPSTONE PRIMARY, PORT SHEPSTONE SECONDARY SCHOOL, JAI<br>PRIMARY, MERLEWOOD SECONDARY, MARBURG SECONDARY, MERL<br>APPROVED.  | IYOLA, BEAXH<br>BRA-MBANGC<br>E SHOPRITE (<br>ENIOR PRIMAN<br>HINDU PRIMA  | H TERMINUS, DAWN VIEW, OLD MAC DONALD, SHELLY BEACH,<br>D VALLEY, OGWINI REGIONAL OFFICE, PICKS PAY, PORT<br>CHECKERS, O.K. FURNITURE STORE, PORT SHEPSTONE HIGH<br>RY, SUID-NATAL HOERSKOOL, SUID-NATAL PRIMERE SKOOL, PORT<br>RY, R.A. ENGAR PRIMARY, MARBURG PRIMARY, MERLEWOOD  |  |  |  |
| 12.2            | 2206EX22067A00056412 - GAMALAKHE TO PORT SHEPSTONE ROUTE I   | DESCRIPTION  | Ŀ   |  |  |  |
|                 | FROM GAMALAKHE TOWNSHIP, TURN LEFT ONTO IZOTSHA/ OLD MAIN BUSHVALE ROAD, TURN RIGHT ONTO R102, TURN LEFT ONTO MAIN HARDING ROAD TO ESCOMBE STREET, TURN RIGHT ONTO AIKEN STREET, TURN LEFT ONTO REYNOLD STREET, TURN LEFT ONTO BAZLEY STREET, TURN RIGHT ONTO N2/R102, TURN LEFT ONTO R620, TURN LEFT ONTO MARINE DRIVE, TURN LEFT ONTO REYNOLD STREET, TURN LEFT ONTO BAZLEY STREET, TURN RIGHT ONTO N2/R102, TURN LEFT ONTO R620, TURN LEFT ONTO MARINE DRIVE, TURN LEFT ONTO TOMARGATE TOWN, TURN RIGHT ONTO BAZLEY STREET, TURN RIGHT ONTO N2/R102, TURN LEFT ONTO R620, TURN LEFT ONTO MARINE DRIVE, TURN LEFT ONTO TODDER ROAD AND BACK, TURN LEFT ONTO BOBBY LOCK ROAD, TURN ONTO LOUIS BOTH AVENUE, TURN LEFT ONTO LINKS ROAD, TURN LEFT ONTO TEDDER ROAD AND BACK, TURN RIGHT ONTO BUSHVALE ROAD TO GAMALAKHE OR BACK TO PORT SHEPSTONE. STOPPING POINTS: PICK UP AND DROP OF PASSENGERS FROM THE FOLLOWING AREAS:- GAMALAKHE TOWNSHIP, INKULU, OINABOUT, ESIGEDLENI, KWAXABA, EMOQLOMBENI, MARBURG, PORT SHEPSTONE TOWN, ZEBRA / MBANGO VALLEY, OGWINI REGIONAL OFFICE, NASH SERVICE STATION, PORT SHEPSTONE, SAVIDI TECHNICAL COLLEGE, PORT SHEPSTONE HOSPITAL, PICK 'N PAY, PORT SHEPSTONE POST OFFICE, O.K. FURNITURE, SHOPRITE CHECKERS, OLD MAC DONALD, DAWN VIEW, BEACH TERMINUS, MYOLA, SURF BAY, ST MICHAEL'S SHELLY BEACH, ESKOM, IVUNGU, IKOMITI EZINYONINI, MANABA FEDERATED TIMBERS, BP GARAGE, ENGINE GARAGE, SPAR SUPERMARKET, MANABA, ENKONGWENI, MARGATE TOWN, CHECKERS, SHOPRITE TOWN, CHECKERS, SHO |  |   |  |  |  |
| 12.3            | 2206EX22067A00056413 - GAMALAKHE TO PORT SHEPSTONE VIA IZOT  |  |   |  |  |  |
|                 | FROM GAMALAKHE TOWNSHIP PROCEED TO LAMALIA, TURN LEFT ONTO IZOTSHA/ BUSHVALE ROAD, PROCEED TO MARBURG, TURN LEFT ONTO<br>HARDING ROAD/ N2 AND BACK, TURN LEFT ONTO UMZIMKHULU SUGAR MILL ROAD, TURN RIGHT ONTO ALBERSVILLE ROAD, TRURN RIGHT ONTO<br>MBANGO VALLEY ROAD AND BACK, TURN RIGHT ONTO ALBERSVILLE ROAD, PROCEED ONTO REYNOLD STREET. TURN RIGHT ONTO BENNIS PORT<br>SHEPSTONE STREET, PROCEED TO MARINE DRIVE AND BACK, TURN RIGHT ONTO REYNOLD STREET, TURN LEFT ONTO BAZLEY STREET, TURN LEFT<br>ONTO R102, TURN LEFT ONTO R102, TURN LEFT ONTO ALBERSVILLE ROAD, PROCEED ONTO REYNOLD STREET. TURN LEFT ONTO BAZLEY STREET, TURN LEFT<br>ONTO R102, TURN LEFT ONTO R102, TURN LEFT ONTO AIKEN STREET AND TURN LEFT ONTO ESCOMBE STREET AND BACK TO GAMALAKHE.<br>STOPPING POINTS: GAMALAKHE - MARGATE TAXI OWNERS ASSOCIATION'S TAXIS TRANSPORT PASSENGERS FROM GAMALAKHE TOWNSHIP,<br>IMKULU, QINABOUT, ESIGEDLENI, EMQOLOMBENIAND THEMBALIHLE FULL OF PASSENGERS PICKING AND DROPPING OF PASSENGERS IN THE<br>FOLLOWING AREA: IZOTSHA, EMNQAMULEZWENI, SKOGHEIM, MARBURG BATES AND PORT SHEPSTONE TOWN, PICK AND DROP OFF LEARNERS AT<br>MARBURG SECONDARY, MELERWOOD SECONDARY, MERLEYWOOD PRIMARY, MERLEWOOD PRE-PRIMARY. MARBURG PRIMARY, AA ENGAR<br>PRIMARY, PORT SHEPSTONE PRIMARY, JAI HINDU PRIMARY, PORT SHEPSTONE SECONDARY, PORT SHEPSTONE JUNIOR AND SENIOR PRIMARY,<br>SUID-NATAL HOCENSKOOL, PORT SHEPSTONE PROVINCIAL HOSPITAL, PORT SHEPSTONE SIGCONDARY, PORT SHEPSTONE JUNIOR AND SENIOR PRIMARY,<br>SUID-NATAL HOCENSKOOL, PORT SHEPSTONE PROVINCIAL HOSPITAL, PORT SHEPSTONE HIGH SCHOOL, PICK 'N PAY, PORT SHEPSTONE POST<br>OFFICE, O.K. FURNITURE, SHOPRITE CHECKERS AND BACK TO GAMALAKHE TOWNSHIP.   |  |   |  |  |  |
| 12.4            | 2206EX22067A00056418 - GAMALAKHE VIA MARGATE TO PORT SHEPS   | TONE ROUTE   | DESCRIPTION   |  |  |  |
|                 | MARGATE - GAMALAKHE TAXI OWNERS ASSOCIATION TAXIS FROM TI<br>MARGATE USING MARINE DRIVE, TURN RIGHT ONTO ERAMUS ROAD,<br>ALEXANDER ROAD, TURN RIGHT ONTO TEDDER STREET, PROCEED T<br>ROAD, PROCEED TO ROOSEVELDT STREET, WARSTKI DRIVE, TURN L<br>LEFT ONTO BAZLEY STREET, TURN RIGHT ONTO CONDER STREET, TI<br>STREET, AND BACK TO RYDER STREET, TURN RIGHT ONTO CONDER STREET, TI<br>STREET, TURN LEFT ONTO MBANUO VALLEY ROAD AND BACK, TURN<br>ROAD, TURN RIGHT ONTO VAD VALDEY ROAD AND BACK, TURN<br>ROAD, TURN RIGHT ONTO VAD BACK. TURN LEFT ONTO MAIN HAR<br>THE SAME ROUTE AS MENTIONED ABOVE. STOPPING POINTS: OUR T<br>PASSENGERS FROM THE FOLLOWING AREAS: CHECKERS, PRIDE ANI<br>CHECKERS, MARGATE SPORTS SCHOOL, MARGATE PRE - PRIMARY, MARGATE AIRPORT, EZIMSVIMI, KOMITI, ST MICHAEL'S, SURF BAY, ESKOM, SHELLY BEAK<br>SERVICE STATION, PORT SHEPSTONE/ESYIDI TECHNICAL COLLEGE,<br>N'PAY, PORT SHEPSTONE HIGH SCHOOL, PORT SHEPSTONE PROVIN<br>SENIOR PRIMARY, SUD NATAL HOER SKOOL, PORT SHEPSTONE EROVIN<br>SENIOR PRIMARY, SUD NATAL HOER SKOOL, PORT SHEPSTONE SEN<br>JAHINDU, MARBURG PRIMARY, MELERWOOD PRIMARY, MERLEWOOD  | PROCEED TC<br>O LOUIS BOT<br>EFT ONTO RE<br>URN LEFT ON<br>E STREET, TU<br>LEFT ONTO A<br>DDING ROAD, 1<br>AXIS FROM O<br>D PRIDE, MAR<br>AXIS FROM O<br>D PRIDE, MAR<br>AXIS FROM O<br>D PRIMARY<br>ILLAGE OF H<br>A, KWAGXAG;<br>CH, MYOLA, B<br>DUWINI REGI<br>CIAL HOSPITI<br>IIOR PRIMARY | V WARSTKI DRIVE, ROOSEVELDT STREET, TURN RIGHT ONTO<br>HA AVENUE, LINKS ROAD, BOBBY LOCK AND BACK TO PETER<br>20, PROCEED TO MARINE DRIVE, TURN RIGHT ONTO R102, TURN<br>TO REYNOLD STREET, TURN LEFT ONTO DENNIS SHEPSTONE<br>RN LEFT ONTO ROBINSON STREET, TURN LEFT ONTO REYNOLD<br>LBERSVILLE ROAD, TURN LEFT ONTO UMZIMKHULU/OLD DURBAN<br>PROCEED TO ESCOMBE STREET, RETURN TO MARGATE USING<br>UR PICK UP POINTS IN MARGATE PICK UP AND DROP OFF<br>GATE TOWN, MARGATE POLICE STATION, PICK 'N PAY, SHOPRITE<br>IAPPINESS, MARGATE PRIVATE HOSPITAL, EXTENSION 3&7,<br>KA, SOUTH COAST ACADEMY, ENKONGWENI, MANABA,<br>EACH TERMINUS, DRIVE INN, DAWN VIEWOLD MAC DONALD, NASH<br>ONAL OFFICE, OSLO BEACH, /ZEBRA'U UMBAUGO VALLEY, PICK<br>L, PORT SHEPSTONE JUNIOR PRIMARY, PORT SHEPSTONE<br>Y, PORT SHEPSTONE PRIMARY, PORT SHEPSTONE SECONDARY, AND |  |  |  |

| <b>1</b> | 1000  |  |   |   |  |  |  |
|----------|---|--|---|---|--|--|--|
| A.       |   | transport  |   | GAZETTE   |  |  |  |
| G        |   | Department:  |   | LGKZNG48-2023-MAR   |  |  |  |
|          | Sandard State   | Transport Province of KwaZulu-Natal  |   | REGION: ALL   |  |  |  |
| 12.5     | 2206EX2206EZ0   | 0055111 - GAMALAKHE TO MARGATE.  |   |   |  |  |  |
|          | FROM GAMALAH<br>TURN LEFT ONT<br>PASS SEASLOP<br>MARINE DRIVE,<br>SHEPSTONE ST<br>ONTO MBANGO   | (HE TAXI RANK, TURN RIGHT INTO BUSH<br>O LOUIS BOTHA AVENUE, TURN RIGHT<br>ES, PROCEED TO WARTSKI DRIVE, THR<br>TURN RIGHT ONTO R102, TURN LEFT OI<br>REET AND BACK, TURN LEFT ONTO RYE<br>VALLEY ROAD AND BACK TO ALBERSVI  | DUGH ERASMUS ROAD, TURN RIGHT ONTO MAI<br>NTO BAZLEY STREET, TURN LEFT ONTO REYNO<br>VER STREET, TURN RIGHT ONTO ESCOMBE STF  | ROAD, TURN RIGHT ONTO ROOSEVELDT ROAD,<br>RINE DRIVE, PROCEED TO R620 THROUGH TO<br>JLD STREET, TURN LEFT ONTO DENNIS<br>REET, TURN LEFT ONTO REVNOLD, TURN LEFT<br>SAR MILL ROAD PROCEED TO MARBURG, TURN  |  |  |  |
|          | STOPPING POIN   | ITS.   |   |   |  |  |  |
|          | UP AND DROPP<br>HOSPITAL MAR(<br>STATION, VILLA<br>EZINYONINI, IVL<br>SERVICE STATIO<br>PAY, PORT SHE<br>SHEPSTONE HI<br>SHEPSTONE PR   | ING OFF PASSENGERS IN THE FOLLOW!<br>SATE SPORT SCHOOL, MARGATE PRE-P<br>GE OF HAPPINESS, CHECKERS, PICK N.<br>INIGU, IKOMITI ST MICHAEL'S SURF BAY.<br>DN, PORT SHEPSTONE / ESAVIDI TECHN<br>PSTONE PROVINCIAL HOSPITAL, PORT :<br>3H SCHOOL, PORT SHEPSTONE JUNIOR<br>IMARY SCHOOL, PORT SHEPSTONE SE(<br>OL, R.A ENGAR PRIMARY SCHOOL, MER  | NG AREA: MARGATE EXTENSION 3&7, EZINSIMI<br>RIMARY SCHOOL, MARGATE PRIMARY SCHOOI<br>74Y, SHOPRITE CHECKERS, KWAMALANDELA,<br>SHELLY BEACH, MYOLA BEACH TERMINUS, OL<br>ICAL COLLEGE, OGWIN REGIONAL OFFICE, OS<br>SHEPSTONE POST OFFICE, SHOPRITE CHECKE<br>PRIMARY SCHOOL, PORT SHEPSTONE SENIOF<br>ONDARY SCHOOL, JAIHINDU PRIMARY SCHOL   | L, SOUTH COAST ACADEMY, MARGATE POLICE<br>KWAGXAGXA, ENKONGWENI, MANABA,<br>D MAC DONALD, DRIVE-IN, DAWN VIEW, NASH<br>JG DEACH, ZEBRA/MBANGO VALLEY, PICK 'N<br>RS IN PORT SHEPSTONE TOWN, PORT  |  |  |  |
| 12.6     | 2206EX2206EZ0   | 0056417 - GAMALAKHE VIA MARGATE VI   | A IVUNGU/ST MICHAEL/SHELLY BEACH/IZOTSH/  | A ROUTE DESCRIPTION:  |  |  |  |
|          | ESKOM, SHELLY<br>TO WARSTKI DF<br>LOCK AND BACH<br>ASSOCIATION'S<br>QIMAABOUT, ES<br>HAPPINESS, MA  | ' BEACH AND BACK STILL USING MARIN<br>IVE ONTO ROOSEVELDT STREET PICKII<br>(, USING THE SAME ROUTE AS MENTION<br>TAXIS PICK UP AND DROP OFF PASSEN<br>IGEDLENI, KWAXABA, ST MICHAELS, SH<br>RGATE PRIVATE HOSPITAL, MARGATE S<br>U, LUSTRE PLATING OR VIA ZOTSHA US  | NTO LAMALIA STRAIGHT TO ST MICHAEL'S, TUF<br>E DRIVE, TURN LEFT INTO MARGATE TOWN, TU<br>NG UP AND DROPPING OF PASSENGERS, PROC<br>IED - ABOVE BACK TO GAMALAKHE TOWNSHIP<br>GERS FROM GAMALAKHE TOWNSHIP, INKULU,<br>ELLY BEACH, IVUNGU EZINYONINI, MANABA, EI<br>PORT SCHOOL, MARGATE PRE-PRIMARY, MAR<br>ING BUSHYVALE ROAD ZOTSHA, TURN RIGHT C   | CEED ONTO TEDDER STREET, ACROSS BOBBY<br>STOPPING POINTS: MARGATE - GAMALKHE<br>THEMBALIHLE, EMQOLOMBENI, ENSAMUWINI,<br>KONGWENI, MARGATEIN TOWN, VILLAGE OF<br>GATE PRIMARY, SOUTH COAST ACADEMY,   |  |  |  |
| 12.7     | KZPRERC27249  | 3/1 - 1.4 GAMALAKHE TO MARGATE   |   |   |  |  |  |
|          | ALTERNATE RO  | UTE 2  |   |   |  |  |  |
|          | FORWARD JOURNEY   |  |   |   |  |  |  |
|          | ALONG D202, TI<br>5 / VIENNA DR. E<br>UVONGO — TUF<br>OFF EN ROUTE<br>SEASLOPES RD<br>TURN LEFT INT(<br>INTO AND ALON<br>COLLINGWOOD<br>RETIEF ST 67 —<br>MC CULLUM RD<br>AND ALONG MA<br>ALONG TEDDEF<br>DROP OFF NEX;<br>PUBLIC LIBRAR<br>NORTH DR —<br>UBLIC LIBRAR<br>NORTH DR —<br>2 — 82 AND BAC<br>LEFT INTO AND<br>EMOYENI TAXI F | JRN LEFT INTO AND ALONG HILLSIDE CI<br>SOND AVE / TURN RIGHT INTO AND ALOI<br>NA RIGHT INTO AND ALONG WADEBRIDC<br>RETURN TO UVONGO DR TURN RIGHT I<br>, TURN LEFT INTO AND ALONG BAUHAN<br>D AND ALONG AZALEA ST 9, 93, TURN LE<br>G WINGATE AVE, TURN LEFT INTO AND ALONG RO<br>184 44, TURN LEFT INTO AND ALONG RO<br>29, TURN LEFT INTO AND ALONG ROOS<br>89 — 1, TURN RIGHT INTO AND ALONG ROOS<br>10REEN ST, TURN LEFT INTO AND ALONG ROOS<br>40 — 1, TURN RIGHT INTO AND ALONG ROOS<br>10REEN ST, TURN LEFT INTO AND ALONG ROOS<br>40 — 1, TURN RIGHT INTO AND ALONG ROOS<br>7 TO MARGATE PRIVATE HOSPITAL TUR<br>7, TURN RIGHT INTO AND ALONG NORTH<br>CK UP AND DROP OFF NEXT TO VILLAG<br>6, TURN LEFT INTO AND ALONG NORTH<br>ALONG WARTSKI DR— PICK UP AND DR<br>74NK. | ESC., NOLANGENI RD 5 — 84, FAIRWAY 1— 17<br>(5) MARINE DR, TURN RIGHT INTO AND ALONG<br>HE RD, TURN RIGHT INTO AND ALONG PIONEER F<br>NTO AND ALONG R620 PICK UP AND DROP OFF<br>A VE 45, TURN RIGHT ONTO FIR AVE 10, TURN<br>FT INTO AND ALONG FLAMBOYANT AVE — PICI<br>ALONG ALEXANDER AVE PICK UP AND DROP OF<br>ALLY RD 36 —42 PICK UP AND DROP OFF EN RC<br>EVELDT ST, TURN LEFT INTO AND ALONG VAL<br>AWENSKI DR, TURN LEFT INTO AND ALONG VAL<br>AWENSKI DR, TURN LEFT INTO AND ALONG VAL<br>AWENSKI DR, TURN LEFT INTO AND ALONG VAL<br>MOD ROP OFF AT SEASLOPES TURN RIGHT INTO<br>N LEFT INTO AND ALONG MUNROE AVE 2 — 28<br>H OR 26, TURN LEFT INTO AND ALONG STURTGI<br>OF HAPPINESS — OR TURN RIGHT INTO AND | ALONG R620 — TURN RIGHT INTO AND ALONG<br>V LEFT INTO AND ALONG BAUHANIA AVE 15,<br>K UP AND DROP OFF EN ROUTE TURN LEFT<br>IFF EN ROUTE — PROCEED INTO AND ALONG<br>DITE — TURN RIGHT INTO AND ALONG PIET<br>NIEKERK ST, TURN RIGHT INTO AND ALONG<br>CONARD ST / BERMAN RD, TURN RIGHT INTO<br>30THA AVE 2 — 26, TURN LEFT INTO AND<br>ALONG WARTSKI DR.— PICK UP AND<br>PICKUP AND DROP OF NEXT OT MARGATE<br>UESSE DR, TURN LEFT INTO AND ALONG<br>ALONG JENKINS, PROCED TO CAMPBELL RD<br>IRN RIGHT INTO AND ALONG VALLEY RD, TURN |  |  |  |
|          | RETURN ROUTE  |  |   |   |  |  |  |
| 12.8     |   | MALAKHE TOWNSHIP GENERALLY ALON<br>33 - 1.5 GAMALAKHE TO SOUTH COAST I   |   |   |  |  |  |
|          | FORWARD ROU   | TE   |   |   |  |  |  |
|          | ROAD, AT THE T<br>ALONG P200, TU<br>PICK UP AND DE  | RAFFIC CIRCLE, YIELD LEFT, PROCEED<br>JRN RIGHT INTO AND ALONG P55, PROC<br>ROP OFF NEXT TO SOUTH COAST TOYO   | T INTO AND ALONG RAY NKONYENI ROAD, PR<br>INTO AND ALONG D2125 WHICH BECOMES P48<br>EED WITH P55, TURN RIGHT ONTO ROUND ABC<br>TA — RETURN AND TURN LEFT ONTO ROUND –<br>COP OFF ZONE — PICK UP AND DROP OFF AT S   | 2, PROCEED WITH P482, TURN LEFT INTO AND<br>DUT, TURN LEFT TO SOUTH COAST TOYOTA —<br>– ABOUT, TURN RIGHT INTO AND ALONG P55,   |  |  |  |
|          | RETURN JOURN  | ΙΕΥ  |   |   |  |  |  |
| 12.9     |   | MALAKHE TOWNSHIP GENERALLY ALON  | G THE FORWARD ROUTE IN REVERSE.   |   |  |  |  |
| 12.9     | FORWARD JOU   | 32 - 1.6 GAMALAKHE TO SHELLY BEACH   |   |   |  |  |  |
|          | FROM APPROVE<br>AT TRAFFIC, CIF<br>ALONG R620 —<br>ZONE.  | ED TAXI RANK IN GAMALAKHE TOWNSHI<br>RCLE YIELD LEFT, PROCEED TO D2125 V<br>PICK UP AND DROP OFF NEXT TO ST MI   | HICH BECOMES P482, PROCEED WITH P482, C   | II ROAD PROCEED WITH RAY NKONYENI ROAD,<br>ROSS P200 ONTO D202, TURN LEFT INTO AND<br>ND AT SHELLY BEACH PICK UP AND DROP OFF   |  |  |  |
|          | RETURN JOURN  |  |   |   |  |  |  |
|          | RETURN TO GA  | MALAKHE TOWNSHIP GENERALLY FOLL  | OWING THE FORWARD ROUTE IN REVERSE.   |   |  |  |  |

|       |  | transport   | G   | AZETTE  |
|-------|--|---|---|---|
| 27    |  | Department:   | •   |   |
| 1     |  | Transport   |   | KZNG48-2023-MAR   |
|       | State State  | Province of KwaZulu-Natal   | RE  | GION: ALL   |
| 12.10 | KZPRERC27406   | 31 - 1.7 GAMALAKHE TO EXT 3, 7 & 8  |   |   |
|       | FORWARD JOUR   | RNEY  |   |   |
|       | TRAFFIC CIRCLE<br>PROCEED WITH<br>LEFT INTO AND<br>AVE, TURN LEFT<br>FLAMBOYANT A                                    | E YIELD LEFT, PROCEED INTO AND ALONG<br>IP200, TURN LEFT INTO AND ALONG BOBB<br>ALONG WARTSKI DR / ROOSEVELDT ST —<br>I INTO AND ALONG ALEXANDER AVENUE, i<br>VE, AZALEA ST 9, 93, BAUHANIA AVE 15, TI  | INTO AND ALONG RAY NKONYENI ROAD, PROCEE<br>D2125 WHICH BECOMES P482, PROCEED WITH P4<br>Y LOCK, PROCEED TO SHEPSTONE AVENUE - PICI<br>PICK UP AND DROP OFF EN ROUTE — TURN RIGH<br>URN RIGHT INTO AND ALONG WINGATE AVENUE,<br>IRN LEFT INTO AND ALONG FIR AVE 10, TURN RIG<br>UP AND DROP OFF EN ROUTE — TURN LEFT TO K   | 182, TURN RIGHT INTO AND ALONG P200,<br>K UP AND DROP OFF EN ROUTE — TURN<br>IT INTO AND ALONG TEDDER / JELLICOE<br>TURN RIGHT INTO AND ALONG<br>HT INTO AND ALONG BAUHANIA AVE 45,                                   |
|       | RETURN ROUTE   |   |   |   |
|       |  | MALAKHE TOWNSHIP GENERALLY ALONG  | THE FORWARD ROUTE IN REVERSE.   |   |
| 12.11 |  | 29 - CHARTER SERVICE  |   |   |
|       | FROM APPROVE   | ED TAXI RANK IN GAMALAKHE TOWNSHIP  | O POINTS WITHIN THE PROVINCE OF KWAZULU -   | – NATAL ONLY.   |
| 40.60 |  | SETTING DOWN OF PASSENGERS ALONG  | THE ROUTE.  |   |
| 12.12 |  | 78 - 1.1 GAMALAKHE TO MARGATE   |   |   |
|       | FORWARD ROU  | TE  |   |   |
|       | THE TRAFFIC CI<br>BUSHYVALE RD<br>ROUTE TURN LE<br>LEFT INTO AND<br>PROCEED WITH                                     | RCLE YIELD LEFT, PROCEED INTO AND AL<br>, TURN LEFT INTO AND ALONG BOBBY LOC<br>EFT INTO AND ALONG LOUIS BOTHA AVE, 1<br>ALONG TEDDER AVE, TURN RIGHT INTO A<br>WARTSKI DR PICK UP AND DROP OFF NE?   | TURN LEFT INTO AND ALONG RAY NKONYENI RD,<br>ONG D2125 WHICH BECOMES P482, PROCEED WIT<br>K, TURN RIGHT INTO AND ALONG TEDDER AVE AY<br>URN RIGHT INTO AND ALONG BOBBY LOCK, TURN<br>VD ALONG ROOSEVELDT ST, PASS SEASLOPE PIC<br>(T TO MARGATE HOSPITAL AND SHOPRITE CHECK<br>K N PAY TURN LEFT INTO MARGATE / EMOYENI TA  | TH P482, TURN RIGHT INTO AND ALONG<br>ND BACK PICK UP AND DROP OFF EN<br>I RIGHT INTO AND ALONG LINKS RD, TURN<br>X: UP AND DROP OFF AT SEASLOPE<br>KERS - TURN RIGHT INTO AND ALONG                                  |
|       | RETURN JOURN   | IEY   |   |   |
|       | RETURN TO GAI  | MALAKHE TOWNSHIP GENERALLY ALONG  | THE FORWARD ROUTE IN REVERSE.   |   |
| 12.13 | KZPRERC27408   | 27 - 1.2 GAMALAKHE TO PORT SHEPSTONE  | / SHELLY BEACH  |   |
|       | FORWARD ROU  | TE  |   |   |
|       | WITH R620 PICK<br>OFF NEXT TO PO<br>TURN LEFT INTO<br>SHEPSTONE JU   | LUP AND DROP OFF ALONG R620 TURN RI<br>ORT SHEPSTONE HIGH SCHOOL, PORT SH<br>O AND ALONG REYNOLDT ST, TURN LEFT I<br>NIOR / SENIOR PRIMARY, SUID NATAL HIG  | T MICHAEL'S USING KNOX GORE RD, TURN LEFT I<br>SHT INTO AND ALONG R102, TURN LEFT INTO AND<br>EPSTONE HOSPITAL, HIBISCUS HOSPITAL, TURN F<br>TTO AND ALONG DENNIS SHEPSTONE ST PICK UP<br>1 SCHOOL RETURN AND TURN LEFT INTO AND ALC<br>AND ALONG ESCOMBE ST / NELSON MANDELA D   | ALONG BAZLEY ST PICK UP AND DROP<br>RIGHT INTO AND ALONG CONNOR ST,<br>AND DROP OFF NEXT TO PORT<br>ONG RYDER ST PICK UP AND DROP OFF   |
|       | RETURN JOURN   | IEY   |   |   |
|       | RETURN TO GAI  | MALAKHE TOWNSHIP GENERALLY ALONG  | THE FORWARD ROUTE IN REVERSE.   |   |
| 12.14 | KZPRERC27408   | 76 - 1.3 GAMALAKHE TO PORT SHEPSTONE  |   |   |
|       | FORWARD ROU  | TE  |   |   |
|       | EMQOLOMBENI,<br>INTO AND ALON<br>LEFT INTO AND   | , NSANGWINI, MADLALA, OKHALWENI, THA<br>G L1025 AND BACK TO D916, AT THE TRAF   | FINTO AND ALONG RAY NKONYENI RD, ( D916) PIC<br>TENI, QINABOUT, MSIKABA, RETURN AND PROCEE<br>FIC CIRCLE YIELD LEFT, PROCEED INTO AND ALOI<br>COUTE TURN RIGHT INTO AND ALONG N2, TURN LE   | ED INTO AND ALONG D916, TURN LEFT<br>NG D2125, WHICH BECOMES P482, TURN   |
|       | RETURN JOURN   | IEY   |   |   |
|       | RETURN TO GAI  | MALAKHE TOWNSHIP GENERALLY ALONG  | THE FORWARD ROUTE IN REVERSE.   |   |
| 12.15 | KZPRERC274092  | 25 - 1.4 GAMALAKHE TO PORT SHEPSTONE  |   |   |
|       | FORWARD ROU  | TE  |   |   |
|       | PROCEED TO D<br>ROUTE PROCEE<br>HLANGANANI PF<br>LEFT INTO AND<br>NEXT TO JAI HIM<br>BACK PICK UP A<br>AND ALONG DEI | 2125 WHICH BECOMES P482, PROCEED TC<br>ED WITH BUSHYVALE RD, TURN LEFT INTO<br>RIMARY / MERLEWOOD PRE-PRIMARY, MA<br>ALONG UMZIMKHULU SUGAR MILL RD (P44<br>ID AND PORT SHEPSTONE SECONDARY P<br>IND DROP OFF NEXT TO PORT SHEPSTON<br>NNIS SHEPSTONE ST - PICK UP AND DROP | INTO AND ALONG RAY NKONYENI RD ( D916 ), AT<br>LAMALIA, TURN LEFT INTO AND ALONG BUSHYVA<br>AND ALONG N2 AND BACK PICK UP AND DROP OF<br>RBURG SECONDARY, MARBURG PRIMARY, RA EN<br>(4), TURN RIGHT INTO AND ALONG PELICAN / ALBE<br>ROCEED WITH ALBERSVILLE RD, TURN RIGHT INTO<br>E PRIMARY - TURN RIGHT INTO AND ALONG MEMC<br>OFF NEXT TO PORT SHEPSTONE JUNIOR / SENIO<br>OCEED INTO PORT SHEPSTONE TAXI RANK. | ALE RD PICK UP AND DROP OFF EN<br>F NEXT TO MERLEWOOD SECONDARY,<br>GAR PRIMARY, JAI HIND PRIMARY TURN<br>RSVILLE RD PICK UP AND DROP OFF<br>O AND ALONG MBANGO VALLEY RD AND<br>DRIAL / REYNOLDT ST, TURN RIGHT INTO |
|       | RETURN JOURN   | IEY   |   |   |
|       | RETURN TO GAI  | MALAKHE TOWNSHIP GENERALLY ALONG  | THE FORWARD ROUTE IN REVERSE.   |   |

|       |  | transport   |  | GAZETTE  |
|-------|--|---|--|--|
| - Sh  |  | Department:   |  | LGKZNG48-2023-MAR  |
| Ę     | Million State  | Transport<br><b>Province of KwaZulu-Natal</b>   |  | REGION: ALL  |
| 12.16 | KZPRERC27409   | 74 - 1, 5 GAMALAKHE TO MARGATE / IZOTSHA / IV   | UNGU /ST MICHAELS / SHELLY BEACH   |  |
|       | FORWARD ROU  | TE  |  |  |
|       | NSANGWINI, QIN<br>AT MSIKABA, TU<br>ONTO D21251 / F<br>ALONG R620 / M<br>ALONG P196 PIC<br>SHELLY BEACH<br>INTO AND ALON<br>CHECKERS, MAI<br>TURN RIGHT ON | ED TAXI RANK IN GAMALAKHE, TURN RIGHT INTO<br>VABOUT, ESIGEDLENI, KWAXABA, KWAMADLALA I<br>RN RIGHT ONTO P55, TURN RIGHT ONTO R620, F<br>482, TURN LEFT ONTO P200 PICK UP AND DROP<br>ARINE DR., OR ALTERNATIVELY FROM LZOTSHA<br>X: UP AND DROP OFF EN ROUTE TURN RIGHT ON<br>PICK UP AND DROP OFF EN ROUTE TURN RIGHT ON<br>PICK UP AND DROP OFF POPOSITE ESKOM, SUR<br>G UPLANDS / ERASMUS RD PICK UP AND DROP C<br>RGATE PRIVATE HOSPITAL - PROCEED ONTO WA<br>ITO LINKS RD, TURN LEFT ONTO BOBBY LOCKE,<br>T INTO MARGATE / EMOYENI TAXI RANK. | JSING D916, RETURN AND TURN LEFT<br>ROCEED TO MARGATE / EXT 3, 7 & 8 C<br>OFF EN ROUTE TURN RIGHT ONTO R3<br>PROCEED WITH P200, TURN RIGHT IN<br>TIO R102, TURN LEFT ONTO R620 – PIG<br>F BAY, ST MICHAEL'S, LVUNGU, MANAI<br>DFF OPPOSITE OLD PRICE AND PRIDE,<br>RTSKI / LAWENSKI DR - TURN LEFT ON                      | INTO AND ALONG L1025 PICK UP COMMUTERS<br>RALTERNATIVELY FROM D916 PROCEED<br>19 / P55 / LZOTSHA RD, TURN RIGHT INTO AND<br>TO AND ALONG N2, TURN LEFT INTO AND<br>X UP AND DROP OFF EN ROUTE PROCEED TO<br>BA TURN LEFT ONTO MARINE DR, TURN RIGHT<br>MARGATE POLICE STATION, PICK N PAY,<br>NTO ROOSEVELDT / TEDDER / JELLICOE AVE,  |
|       | RETURN JOURN   | IEY   |  |  |
|       | RETURN TO GAI<br>D2125 AND D916  | MALAKHE TOWNSHIP GENERALLY ALONG THE FO   | DRWARD ROUTE IN REVERSE USING M  | IAINLY R620, R102, P196, P200 AND P482 /   |
| 12.17 | KZPRERC27413   | 66 - 1.1 GAMALAKHE TO PORT SHEPSTONE  |  |  |
|       | FORWARD JOUR   | RNEY  |  |  |
|       | TRAFFIC CIRCLE<br>TURN RIGHT INT<br>L 1025, RETURN<br>UP AND DROP C<br>SKOGHEIM — TI<br>DROP OFF NEX<br>TURN RIGHT INT<br>WATTLE DR, TU<br>ALONG DEEP V/   | ED TAXI RANK IN GAMALAKHE, TURN LEFT INTO A<br>E, YIELD LEFT, PROCEED INTO AND ALONG D2121<br>TO AND ALONG RAY NKONYENI ROAD, TURN RIG<br>AND TURN LEFT INTO AND ALONG 02125, WHICH<br>DFF NEXT TO IZOTSHA PRIMARY — PROCEED WIJ<br>JRN LEFT INTO AND ALONG N2 — PICK UP AND D<br>T TO HLANGANANI PRIMARY — RETURN TO N2 AN<br>T O AND ALONG PINE ST — PICK UP AND DROP OI<br>RN LEFT INTO AND ALONG PALM DR, N2, PROCEI<br>ALE RD — PICK UP AND DROP OFF NEXT TO MAR<br>ALE RD — PICK UP AND DROP OFF EN ROUTE — PROCEE<br>XI RANK                 | 5 OR ALTERNATIVELY, FROM APPROVE<br>1T INTO AND ALONG 11025 — PICK UP<br>BECOMES P482, PROCEED WITH P48;<br>1H P200 — PICK UP AND DROP OFF AL<br>ROP OFF NEXT TO MERLEWOOD SEC<br>1D TURN LEFT INTO AND ALONG PALM<br>FF NEXT TO MERLEWOOD PRIMARY AN<br>ED TO MARBURG — PICK UP AND DRO<br>BURG SECONDARY — RETURN AND TI | ED TAXI RANK IN GAMALAKHE TOWNSHIP,<br>AND DROP OFF EN ROUTE — PROCEED WITH<br>2, TURN LEFT INTO AND ALONG P200 — PICK<br>ONG P200 EG IZOTSHA, EMNOAMULEZWENI,<br>ONDARY — PROCEED WITH N2 — PICK UP AND<br>DR. TURN LEFT INTO AND ALONG WATTLE DR,<br>ND MERLEWOOD PRE-PRIMARY — RETURN TO<br>P OFF EN ROUTE — TURN LEFT INTO AND<br>URN LEFT INTO AND ALONG N2, P196 (MAIN |
|       | RETURN JOURN   | EY  |  |  |
|       | RD TURN RIGHT<br>OFF NEXT TO HI<br>ALONG PINE ST<br>ALONG WATTLE<br>ALONG P200, TU<br>LL 025 PICK UP<br>AND DROP OFF                                       | ED TAXI RANK IN PORT SHEPSTONE, TURN LEFT<br>INTO AND ALONG N2 — PICK UP AND DROP OFF<br>LANGANANI PRIMARY — RETURN INTO AND ALOI<br>— PICK UP AND DROP OFF NEXT TO MERLEWOO<br>DR, PALM DR, N2, AT MARBURG TURN RIGHT IN<br>TWR RIGHT INTO AND ALONG P482, PROCEED TO<br>AND DROP OFF ALONG 1.41025 — RETURN AND T<br>ALONG DL 089 — RETURN AND TURN LEFT INTO<br>DROP OFF EN ROUTE  | NEXT TO MERLEWOOD SECONDARY -<br>IG N2, TURN LEFT INTO AND ALONG P.<br>D PRIMARY AND MERLEWOOD PRE —<br>TO AND ALONG P200 — PICK UP AND D<br>D2125 / RAY NKONYENI ROAD, TURN F<br>URN RIGHT INTO AND ALONG D916, TI  | — PROCEED WITH N2 — PICK UP AND DROP<br>ALM DR, WATTLE OR, TURN RIGHT INTO AND<br>PRIMARY, RETURN AND TURN LEFT INTO AND<br>DROP OFF ALONG P200 — PROCEED INTO AND<br>RIGHT INTO AND ALONG LL 025, PROCEED WITH<br>URN LEFT INTO AND ALONG DL 089 — PICK UP  |
| 12.18 | KZPRERC27413   | 66/1 - 1.1 GAMALAKHE TO PORT SHEPSTONE  |  |  |
|       | ALTERNATE RO   | UTE 1   |  |  |
|       | CRESTON COLL<br>TURN RIGHT INT<br>RETURN INTO A<br>AND ALONG DEI<br>SHEPSTONE ST<br>LEFT INTO AND  | ED TAXI RANK IN GAMALAKHE, FOLLOW ROUTE A<br>EGE — PICK UP AND DROP OFF ALONG D440 — T<br>TO AND ALONG RI 02, TURN LEFT INTO AND ALON<br>NNS SHEPSTONE ST — TURN RIGHT INTO AND<br>NNIS SHEPSTONE ST — PICK UP AND DROP OFF<br>, TURN LEFT INTO AND ALONG VOORTREKKER S<br>ALONG DENNIS SHEPSTONE ST, TURN LEFT INTO<br>EED INTO PORT SHEPSTONE TAXI RANK.  | URN LEFT INTO AND ALONG MARINE I<br>G BAZLEY ST PICK UP AND DROP OI<br>ALONG CONNOR ST, TURN LEFT INTO<br>NEXT TO PORT SHEPSTONE JUNIOR /<br>T PICK UP AND DROP NEXT TO SUIE   | DR PICK UP AND DROP OFF ALONG R620 —<br>FF NEXT TO PORT SHEPSTONE HOSPITAL —<br>AND ALONG REYNOLDT ST, TURN LEFT INTO<br>SENIOR PRIMARY — PROCEED WITH DENNIS<br>) — NATAL HIGH SCHOOL —RETURN AND TURN  |
|       | RETURN JOURN   | EY  |  |  |
|       |  | MALAKHE TOWNSHIP GENERALLY ALONG THE FO   | DRWARD ROUTE IN REVERSE.   |  |
| 12.19 | KZPRERC27413   | 56/2 - 1.1 GAMALAKHE TO PORT SHEPSTONE  |  |  |
|       | ALTERNATE RO   | UTE 2   |  |  |
|       | WHITE CITY — F<br>EN ROUTE — RE<br>HIND AND PORT   | ED TAXI RANK IN GAMALAKHE, FOLLOW ROUTE A<br>PICK UP AND DROP OFF NEXT TO COVENANT CHI<br>TURN TO WHITE CITY, CROSS P464 AND JOIN PE<br>SHEPSTONE SECONDARY — PROCEED WITH AL<br>D ALONG RYDER ST INTO PORT SHEPSTONE TAX   | JRCH — PROCEED INTO AND ALONG S<br>LICAN ST, TURN RIGHT ONTO ALBERS<br>BERSVILLE RD, TURN LEFT INTO AND  | STRELITZIARD ST — PICK UP AND DROP OFF<br>SVILLE RD — PICK UP AND DROP OFF NEXT JAI  |
|       |  | <i>,</i>  |  |  |
|       | FROM APPROVE<br>PICK UP AND DF   | r<br>ED TAXI RANK IN GAMALAKHE FOLLOW ROUTE A:<br>ROP OFF EN ROUTE — PROCEED WITH DL 014 AN<br>ALONG PL 96, TURN LEFT INTO AND ALONG SLIP   | D TURN RIGHT INTO AND ALONG N2   | - PICK UP AND DROP OFF EN ROUTE - TURN   |
|       | RETURN JOURN   | IEY   |  |  |
|       | RETURN TO GAI  | MALAKHE TOWNSHIP GENERALLY ALONG THE FO   | ORWARD ROUTE IN REVERSE.   |  |

|       |  | <b>transport</b> Department: Transport Province of KwaZulu-Natal   |   | GAZETTE<br>LGKZNG48-2023-MAR<br>REGION: ALL  |
|-------|--|--|---|--|
| 12.20 | KZPRERC274136  | 66/3 - 1.1 GAMALAKHE TO PORT SHEPSTONE   |   |  |
|       | ALTERNATE RO   | UTE 3  |   |  |
|       | TURN RIGHT INT<br>TO SOUTH COAS<br>LEFT INTO AND<br>TURN LEFT IN<br>NEXT TO RADIO<br>RD, JOIN MITCH<br>SHEPSTONE TA  | ST TOYOTA — RETURN ONTO ROUND — ABO<br>ALONG R620, TURN LEFT INTO AND ALONG U<br>TO AND ALONG ENTERPROSE / LALA RD, TUF<br>SUNNY SOUTH, UGU MUNICIPALITY DISASTE<br>ELL DR, PROCEED INTO AND ALONG DENNIS  | ID ABOUT, TURN LEFT ONTO SOUTH CO<br>UT, TURN RIGHT INTO AND ALONG P55<br>MDONI ST / HAAKON ST / SANDDUNE LN A<br>IN RIGHT INTO AND ALONG RANGE RD, LA<br>R MANAGEMENT CENTRE PROCEED WI  | IAST TOYOTA — PICK UP AND DROP OFF NEXT<br>PICK UP AND DROP OFF EN ROUTE — TURN<br>ND BACK - PICK UP AND DROP OFFEN ROUTE<br>LA RO, ALESUND RD PICK UP AND DROP OFF<br>TH N2, TURN LEFT INTO AND ALONG QUARRY  |
|       | OR   |  |   |  |
|       | ALTERNATIVELY  | (  |   |  |
|       | OFF ALONG LL 0<br>N2 — PICK UP A   | ED TAXI RANK IN GAMALAKHE FOLLOW ROUT<br>125 — TURN RIGHT INTO AND ALONG P55, PR<br>ND DROP OFFEN ROUTE — TURN LEFT INTO<br>G SLIPWAY ST, TURN RIGHT INTO PORT SHE   | OCEED WITH P55 AND TURN LEFT INTO AN<br>AND ALONG MAIN HARDING RD — PICK UF   | ND ALONG P200, TURN RIGHT INTO AND ALONG   |
|       | RETURN JOURN   | IEY  |   |  |
|       | FROM APPROVE   | ED TAXI RANK IN PORT SHEPSTONE RETURN  | TO GAMALAKHE TOWNSHIP GENERALLY A   | ALONG THE FORWARD ROUTE IN REVERSE.  |
| 12.21 | KZPRERC274136  | 66/4 - 1.1 GAMALAKHE TO PORT SHEPSTONE   |   |  |
|       | ALTERNATE RO   | UTE 4  |   |  |
|       | INTO AND ALON<br>AND DROP OFF<br>AND ALONG SEZ<br>INTO AND ALON<br>INTO AND ALON<br>AND ALONG MK,<br>INTO AND ALONG MK,<br>INTO AND ALON<br>R102, TURN RIG<br>PICK UP AND DF<br>PICK UP AND DF | ALONG R620 - TURN LEFT INTO AND ALONG<br>AWARD LN 57, KING HARON RD 5, R620, R102<br>G ABINGDON ST — PICK UP AND DROP OFF I<br>G OLD DURBAN RD OR MGAZI AVENUE, PRO<br>HUHLWA RD / MDONI RD, TURN RIGHT INTO A<br>G COMMERCIAL RD, PROCEED AND TURN LE<br>HT INTO AND ALONG AIKEN ST — PICK UP AN<br>GOP OFF ALONG P464 — PROCEED WITH P46 | D, PROCEED INTO AND ALONG STOTT ST,<br>ENA RD / HARRISON DR, TURN LEFT INTO<br>—PICK UP AND DROP OFF NEXT TO PORT<br>IEXT TO SPAR SUPERMARKET AND ALONG<br>ZEED TO PARK RD OR TURN LEFT INTO AN<br>ND ALONG RETHMAN DR, R102 OR FROM<br>FT INTO AND ALONG R102 — PICK UP AND<br>ID DROP OFF ALONG AIKEN ST — TURN RI<br>4, TURN LEFT ONTO PELICAN ST, TURN RI | TURN LEFT INTO AND ALONG R620 — PICK UP<br>AND ALONG UMDONI RD 7, TURN RIGHT INTO<br>SHEPSTONE COUNTRY CLUB — TURN LEFT<br>G ABINGDON ST - RETURN AND TURN RIGHT<br>ID ALONG MICHWOOD RD, TURN RIGHT INTO<br>RETHMAN DR. PROCEED AND TURN RIGHT<br>D DROP OFF ALONG R102 — PROCEED WITH<br>GHT INTO AND ALONG SHOOTER'S HILL — |
|       | RETURN JOURN   | IEY  |   |  |
|       | FROM PORT SH   | EPSTONE TAXI RANK RETURN TO GAMALAKH   | E TOWNSHIP GENERALLY ALONG THE FO   | RWARD ROUTE IN REVERSE.  |
| 12.22 | KZPRERC274136  | 66/5 - 1.1 GAMALAKHE TO PORT SHEPSTONE   |   |  |
|       | ALTERNATE RO   | UTE 5  |   |  |
|       | PROCEED WITH<br>P196, TURN LEF<br>TURN LEFT INTO<br>ALONG CRESCE   | T INTO AND ALONG PROTEA ST, CROSS P464<br>O AND ALONG OCEAN VIEW TO RA ENGAR PR<br>ENT ST, CROSS P464, TURN LEFT INTO AND A  | FREEWAY AT MARBURG, TURN LEFT INTO<br>, PROCEED INTO AND ALONG DAIRY ST, T<br>IMARY — PICK UP AND DROP OFF EN ROL<br>ONG DEEP VALE RD / ANDREASON ST —  | ) AND ALONG N2, TURN LEFT INTO AND ALONG<br>'URN RIGHT INTO AND ALONG FRIESLAND DR,  |
|       | RETURN JOURN   | IEY  |   |  |
|       | RETURN TO GAI  | MALAKHE TOWNSHIP GENERALLY ALONG TH  | E FORWARD ROUTE IN REVERSE.   |  |
| 12.23 |  | 93 - 1.4 GAMALAKHE TO MARGATE  |   |  |
|       | ALTERNATE RO   | UTE 1  |   |  |
|       | FORWARD JOUF   | RNEY   |   |  |
|       | TURN LEFT INTO<br>KWAMADLALA –<br>INTO AND ALON<br>ALONG R620, TU<br>TO PAVILLION A<br>FROM APPROVE<br>BUCKINGHAM R  | G L1025 — PICK UP AND DROP OFF EN ROUT<br>JRN LEFT INTO AND ALONG MARINE DR — TU<br>ND MARGATE POLICE STATION — TURN LEF'<br>ED TAXI RANK IN GAMALAKHE, FOLLOW ROU'<br>D, TURN LEFT INTO AND ALONG MITCHELL ()   | F AT GUGULETHU, SANGWENI, OKHALWEJ<br>3, A2409, A2410 AND A2413, RETURN AND F<br>E PROCEED AND TURN RIGHT INTO AND A<br>RN RIGHT INTO AND ALONG UPLANDS / EI<br>I INTO AND ALONG R620, TURN LEFT INTO<br>E AS PER 1.4 ABOVE UP TO P55 (SOUTH C<br>SREY / QUEEN ST, TURN RIGHT INTO AND  | NI, ENSANGWINI, EMQOLOMBENI, AND<br>PROCEED INTO AND ALONG D916, TURN LEFT<br>LONG P55, R620 PICK UP AND DROP OFF<br>RASMUS ST—PICK UP AND DROP OFF NEXT<br>EMOYENI TAXI RANK OR ALTERNATIVELY<br>JOAST MALL ), TURN RIGHT INTO AND ALONG  |
|       | RETURN JOURN   | IEY  |   |  |
|       | RETURN TO GAI  | MALAKHE GENERALLY ALONG THE FORWARI  | ) ROUTE IN REVERSE.   |  |
|       |  |  |   |  |

|       |  | <b>transport</b><br>Department:<br>Transport<br><b>Province of KwaZulu-Natal</b>   | <b>GAZETTE</b><br>LGKZNG48-2023-MAR<br>REGION: ALL  |
|-------|--|--|---|
| 12.24 | KZPRERC274249  | 93/2 - 1.4 GAMALAKHE TO MARGATE  |   |
|       | ALTERNATE ROI  | JTE 3  |   |
|       | FORWARD JOUF   | RNEY   |   |
|       | LEFT INTO AND<br>PICK UP AND DR<br>AND ALONG BOI<br>LEFT INTO AND<br>SEASLOPE, MAR<br>AND ALONG HAP<br>ALONG STEYNS<br>RIGHT INTO AND ALON<br>INTO AND ALON<br>TURN LEFT INTO<br>29, RIDGE RD 9,<br>R620 — PICK UP | ALONG WINGATE AVE, TURN RIGHT INTO AND A<br>(20P OFF EN ROUTE — TURN LEFT INTO AND AL<br>VZAIER ST 20, TURN RIGHT INTO AND AL ONG F<br>ALONG LOUIS BOTHA 8 TO LEONARD RD 53, TU<br>(3ATE SPORT'S SCHOOL — TURN LEFT INTO AN<br>COURT ST, TURN LEFT INTO AND ALONG KRU<br>RD, PROCEED TO MOURANTE RD, TURN RIGH<br>J ALONG WARTSKI / LAWENSKI DR 63, TURN RIG<br>G TURNBULL RD — PICK UP AND DROP OFF EN<br>AND ALONG MARINE DR OR ALTERNATIVELY<br>1, TURN LEFT INTO AND ALONG CHURCHILL RE<br>AND DROP OFF NEXT TO PICK N PAY — TURN  | AS PER ROUTE 1.4 ABOVE UP TO LAMALIA, TURN RIGHT INTO AND ALONG P200, TURN<br>ALONG ALEXANDER AVE, TURN RIGHT INTO AND ALONG CHRISTOPHER RD, TURN RIGHT INTO<br>ONO PETER RD, TURN RIGHT INTO AND ALONG CHRISTOPHER RD, TURN RIGHT INTO<br>EDERICK RD 79, 49, 26, TURN LEFT INTO AND ALONG VAN RIEBEECK ST 51, 94, TURN<br>RN LEFT INTO AND ALONG SHEPSTONE AVE — PICK UP AND DROP OFF NEXT TO<br>D ALONG LAWENSKI DR, TURN RIGHT INTO AND ALONG O'RELLY RD, TURN RIGHT INTO AND<br>ALONG BLOWENSKI DR, TURN RIGHT INTO AND ALONG O'RELLY RD, TURN RIGHT INTO AND<br>ALONG HARCOURT ST, TURN RIGHT INTO AND ALONG O'RELLY RD, TURN<br>INTO AND ALONG HARCOURT ST, TURN RIGHT INTO AND ALONG O'REILLY RD, TURN<br>SHT INTO AND ALONG WINDSOR AVE 1 TO ELGIN PL. CARILSE CRESC, TURN RIGHT<br>ROUTE — CORSS R820 AND JOIN NATIONALR D197, 185 TO MARINE DR 197, 160,<br>TURN LEFT INTO AND ALONG HOMESTEAD RD, TURN LEFT INTO AND ALONG ASTOR LN<br>60, TURN LEFT INTO AND ALONG ERASMUS RD 5, 45, TURN LEFT INTO AND ALONG<br>LEFT INTO AND ALONG KAK.   |
|       | RETURN ROUTE   |  |   |
| 12.25 |  | MALAKHE GENERALLY ALONG THE FORWARD F  | UUTE IN REVERSE.  |
| 12.25 | ALTERNATE ROI  |  |   |
|       | FORWARD JOUF   |  |   |
|       | INTO AND ALON<br>PROCEED WITH<br>LOCK, TURN LEF<br>ONTO QUARRY I<br>R620 — PICK UP<br>UPLANDS / ERAS<br>PICK UP AND DF   | G P520, TURN RIGHT INTO AND ALONG D337, P<br>MZOBE RD, TURN LEFT INTO AND ALONG D337<br>T ONTO LINKS RD / TEDDER AVE, PROCED AI<br>RD — PICK UP AND DROP OFF AT EXTENSION &<br>AND DROP OFF ALONG R620 - TURN LEFT INT<br>SMUS RD — PICK UP AND DROP OFF NEXT TO I<br>COP OFF NEXT TO PICK N PAY — TURN LEFT IN  | AS PER ROUTE 1.4 UP TO LAMALIA, TURN RIGHT INTO AND ALONG P200, TURN RIGHT<br>ROCEED TO MZOBE RD — PICK UP AND DROP OFF EN ROUTE — RETURN AND<br>/ P520, TURN RIGHT INTO AND ALONG P200, TURN LEFT INTO AND ALONG BOBBY<br>ID TURN LEFT ONTO ALEXANDER AVE, TURN RIGHT ONTO WINGATE AVE, TURN LEFT<br>— RETURN AND TURN LEFT INTO AND ALONG SEASLOPE RD, TURN RIGHT ONTO<br>AND ALONG MARINE DR.— PICK UP AND DROP OFF EN ROUTE — TURN RIGHT ONTO<br>'AVILLION AND MARGATE POLICE STATION — TURN LEFT INTO AND ALONG R620 —<br>TO EMOYENI TAXI RANK.  |
|       | RETURN JOURN   | EY   |   |
| 12.26 |  | 3 & 7, KWANOSITHA AND GAMALAKHE GENER<br>33/4 - 1.4 GAMALAKHE TO MARGATE   | ALLY ALONG THE FORWARD ROUTE IN REVERSE.  |
| 12.20 |  |  |   |
|       | ALTERNATE ROU  |  |   |
|       | LUSTRE PLATING<br>PIONEER RD, TU<br>CRANE RD, TUR<br>SETTLERS RD, F<br>TO CHIDDINGST   | (HE TAXI RANK, FOLLOW ROUTE AS PER 1.4 UP<br>G, EZINSIMBINI, AND CHRISTIAN COLLEGE TUR<br>IRN LEFT INTO AND ALONG JULIA RD, TURN RI(<br>N LEFT INTO AND ALONG CAPTAIN DAVIES RD,<br>ETURN TO CAPTAIN DAVIES RD, TURN RIGHT I<br>ONE RD, RETURN TO PIONEER RD, TURN LEFT  | TO LAMALIA, TURN RIGHT ONTO AND ALONG P200, PICK UP AND DROP OFF NEXT TO<br>V LEFT INTO AND ALONG PIONEER RD / TOMLEY RD / KEMBLE RD, PROCED TO<br>HT INTO AND ALONG CHARLES ADAMS RD, TURN LEFT INTO AND ALONG JOHN<br>TURN RIGHT INTO AND ALONG HALSTERD RD, TURN LEFT INTO AND ALONG<br>MTO AND ALONG OFF RD — PICK UP AND DROP OFF EN ROUTE — PROCEED<br>INTO AND ALONG P35 - PICK UP AND DROP OFF EN ROUTE - PROCEED<br>INTO AND ALONG P35 - PICK UP AND DROP OFF EN ROUTE - PROCEED<br>AND TURN<br>20 / MARINE DR. PROCEED TO MARGATE TAXI RANK.  |
|       | RETURN JOURN   | EY   |   |
|       |  | ALAKHE GENERALLY ALONG THE FORWARD F   | OUTE IN REVERSE.  |
| 12.27 | KZPRERC274259  | 01 - 1.2 GAMALAKHE TO PORT SHEPSTONE   |   |
|       | FORWARD JOUF   | RNEY   |   |
|       | ROUTE PROCEE<br>AND ALONG QU/<br>AND DROP OFF<br>FREEWAY AT M/<br>TURN RIGHT INI<br>ALONG WINGAT<br>AND DROP OFF<br>MIDDLE SCHOO<br>WARTSKI DR   | D TO MZOBE RD, TURN LEFT INTO AND ALONG<br>ARRY RD (EXTENSION 8) — PICK UP AND DROF<br>EN ROUTE — RETURN AND PROCEED WITH QL<br>ARBURG, TURN LEFT INTO AND ALONG RO, P. P19<br>O PORT SHEPSTONE TAXI RANK OR ALTERNA'<br>E AVENUE, TURN LEFT INTO AND ALONG RO<br>L — TURN LEFT INTO AND ALONG RO<br>L — TURN LEFT INTO AND ALONG RO<br>L — TURN LEFT INTO AND ALONG BOTH,<br>PICK UP AND DROP OFF NEXT TO SEASIOPE, M<br>ARGATE POLICE STATION AND PAVILLION – TU<br>RIGHT INTO AND ALONG Rô20 — PICK UP AND<br>DUTH COAST TOYOTA — RETURN AND TURN R<br>TH P55, TURN LEFT INTO AND ALONG Rô20 — PI<br>NEXT TO PICK N PAY — TURN LEFT INTO AND ALONG Rô20 — P | D AND ALONG RAY NKONYENI ROAD / S MAVUNDLA RD — PICK UP AND DROP OFF EN D337, P520, P200, TURN RIGHT INTO AND ALONG WINGATE AVENUE, TURN LEFT INTO OFF EN ROUTE — RETURN AND TURN LEFT INTO AND ALONG QUARRY RD — PICK UP ARRY RD, TURN LEFT INTO AND ALONG GUARRY RD, TURN LEFT INTO AND ALONG SALOPE RD / WINGATE AVENUE (R61, EXIT ) - PICK UP AND DROP OFF ALONG P196 — TURN LEFT INTO AND ALONG SLIPWAY ST, TVELY FOLLOW ROUTE AS PER 1.2 ABOVE UP TO QUARRY RD, TURN RIGHT INTO AND ALONG SUPWAY ST, TVELY FOLLOW ROUTE AS PER 1.2 ABOVE UP TO QUARRY RD, TURN RIGHT INTO AND ALONG SUPWAY ST, TVELY FOLLOW ROUTE AS PER 1.2 ABOVE UP TO QUARRY RD, TURN RIGHT INTO AND ALONG SUPWAY ST / CHRISTOPHER ST / LONEL ST — PICK UP AND DROP OFF NEXT TO AND ALONG UPLANDS RD, MARINE DR — PICK UP AND DROP OFF NEXT TO AND ALONG UPLANDS RD, MARINE DR — PICK UP AND DROP OFF REXT TO SOUTH COAST MALL ICK UP AND DROP OFF ALONG R620 — TURN RIGHT INTO AND ALONG R55 — PICK UP AND DROP OFF ALONG R620 — TURN RIGHT INTO AND ALONG R102 — PICK UP AND DROP OFF ALONG R620 — TURN RIGHT INTO AND ALONG R102 — PICK UP AND DROP OFF ALONG R620 — TURN RIGHT INTO AND ALONG R102 — PICK UP AND DROP OFF ALONG R620 — TURN RIGHT INTO AND ALONG R102 — PICK UP AND DROP OFF ALONG R620 — TURN RIGHT INTO AND ALONG R102 — PICK UP AND DROP OFF ALONG R620 — TURN RIGHT INTO AND ALONG R102 — PICK UP AND DROP OFF ALONG R620 — TURN RIGHT INTO AND ALONG R102 — PICK UP AND DROP OFF ALONG R620 — TURN RIGHT INTO AND ALONG R102 — PICK UP AND DROP OFF ALONG R620 — TURN RIGHT INTO AND ALONG R102 — PICK UP AND DROP OFF ALONG R620 — TURN RIGHT INTO AND ALONG R102 — PICK UP AND DROP OFF ALONG R620 — TURN RIGHT INTO AND ALONG R102 — PICK UP AND DROP OFF ALONG R620 — TURN RIGHT INTO AND ALONG R102 — PICK UP AND DROP OFF ALONG R620 — TURN RIGHT INTO AND ALONG R102 — PICK UP AND DROP OFF ALONG R620 — TURN RIGHT INTO AND ALONG R102 — PICK UP AND DROP OFF ALONG R620 — TURN RIGHT INTO AND ALONG R102 — PICK UP AND DROP OFF ALONG R620 — TURN RIGHT INTO AND ALONG R102 — PICK UP AND DROP OFF ALONG AND ALONG |

|       |   | trancoart  | 0 A 7FTTF  |
|-------|---|--|--|
| M     |   | transport  | GAZETTE  |
| - Sh  |   | Department:<br>Transport   | LGKZNG48-2023-MAR  |
| ~     | STATE STATE   | Province of KwaZulu-Natal  | REGION: ALL  |
| 12.28 | KZPRERC27427  | 38 - 1.3 GAMALAKHE TO PORT SHEPSTON  | ie –   |
|       | FORWARD JOU   |  | -  |
|       | PROCEED TO D<br>AVENUE / QUAP<br>JOIN R61, EXIT<br>—TURN LEFT IN<br>GAMALAKHE, FI<br>ALONG ALEXAM<br>AVENUE — TUR<br>/ WARTSKI DR-<br>DROP OFF NEX<br>SHOPRITE, PRI<br>DR — TURN RIG<br>TRADE DEPOT,<br>ALONG P55, TU<br>RETURN AND T<br>PROCEED WITH<br>INTO AND ALON<br>BAZLEY ST — P<br>DENNIS SHEPS | 2125 WHICH BECOMES P482, PROCEED T<br>IRY RD — PICK UP AND DROP OFF AT EX:<br>FREEWAY AT MARBURG, TURN LEFT INTO<br>ITO AND ALONG SLIPWAY RD TURN RIGH<br>DLLOW ROUTE AS PER 1.3 ABOVE UP TO<br>DER AVENUE, TURN RIGHT INTO AND ALO<br>N RIGHT INTO AND ALONG LINKS RD, TUP<br>PICK UP AND DROP OFF AT SEASLOPE /<br>T TO MARGATE POLICE STATION / PAVILI<br>DE AND PRIDE — TURN LEFT INTO AND ALONG<br>BIRD PARK, UVONGO, ST MICHAEL - ON -<br>RN LEFT ONTO ROUND ABOUT, PROCEED<br>BIRD PARK, UVONGO, ST MICHAEL - ON -<br>RN LEFT ONTO ROUND ABOUT, TURN<br>1PS5, TURN LEFT INTO AND ALONG R820.<br>IG BAZLEY ST — PICK UP AND DROP OFF<br>ICK UP AND DROP OFF ALONG BAZLEY S   | I INTO AND ALONG RAY NKONYENI ROAD, PROCEED TO TRAFFIC CIRCLE, YIELD LEFT,<br>O LAMALIA, TURN RIGHT INTO AND ALONG P200, TURN LEFT INTO AND ALONG WINGATE<br>TENSION 8 — RETURN AND TURN LEFT INTO AND ALONG WINGATE AVENUE / SEASLOPE RD,<br>O AND ALONG N2, TURN RIGHT INTO AND ALONG P190 — PICK UP AND DROP OFF EN ROUTE<br>I INTO PORT SHEPSTONE TAXI RANK OR ALTERNATIVELY FROM APPROVED TAXI RANK IN<br>QUARRY RD, TURN RIGHT INTO AND ALONG WINGATE AVENUE, TURN LEFT INTO AND<br>DNG JELLICOE / TEDDER AVENUE — PICK UP AND DROP OFF ALONG JELLICOE / TEDDER<br>N LEFT INTO AND ALONG BOBBY LOCK, LOUIS BOTHA AVENUE, TURN RIGHT INTO LAWENSKI<br>MARGATE HOSPITAL / CHECKERS — PROCEED INTO AND ALONG GRASMUS RD PICK UP AND<br>DN — TURN LEFT INTO AND ALONG UPLANDS RD — PICK UP AND DROP OFF ALONG ARAINE<br>TH R620 PICK UP AND DROP OFF ALONG R620 IE CROSSROADS, SPAR SUPERMARKET,<br>- SEA, ABRIE SPIES, ESKOM, SHELLY BEACH, PROCEED WITH R620, TURN LEFT INTO AND<br>ALONG FEST, DOTAT — PICK UP AND DROP OFF NEXT TO SOUTH COAST TOYOTA<br>- PICK UP AND DROP OFF ALONG R620 IE CROSSROADS, SPAR SUPERMARKET,<br>- SEA, ABRIE SPIES, ESKOM, SHELLY BEACH, PROCEED WITH R620, TURN LEFT INTO AND<br>ALONG R63T OYOTA — PICK UP AND DROP OFF NEXT TO SOUTH COAST MALL —<br>- PICK UP AND DROP OFF ALONG R620 — TURN RIGHT INTO AND ALONG R012, TURN LEFT<br>INTO AND ALONG R55 — PICK UP AND DROP OFF NEXT TO SOUTH COAST MALL —<br>- PICK UP AND DROP OFF ALONG R620 — TURN RIGHT INTO AND ALONG R021, TURN LEFT<br>INTO AND ALONG R55 — PICK UP AND DROP OFF NEXT TO SOUTH COAST MALL —<br>- PICK UP AND DROP OFF ALONG R620 — TURN RIGHT INTO AND ALONG AND ALONG R020, TURN LEFT<br>INTO AND ALONG CONNOR / MC ARTHUR ST, TURN RIGHT INTO AND ALONG<br>T — TURN LEFT INTO AND ALONG CONNOR / MC ARTHUR ST, TURN RIGHT INTO AND ALONG<br>YDER ST — PICK UP AND DROP OFF NEXT TO SHOPRITE AND TOTAL GARAGE PROCEED |
| 12.29 | KZPRERC27428  | 36 - 1.4 GAMALAKHE TO MARGATE  |  |
|       | FORWARD JOU   | RNEY   |  |
|       | UP AND DROP O<br>INTO AND ALON<br>ALONG MARINE  | OFF EN ROUTE — RETURN AND LEFT INTO<br>IG D202, TURN RIGHT INTO AND ALONG R<br>DR— PICK UP AND DROP OFF EN ROUTE   | IT INTO AND ALONG RAY NKONYENI RD, L1025 — PICK<br>) AND ALONG D2125, TURN LEFT INTO AND ALONG D2125, PROCEED TO P482, PROCEED<br>620, PROCEED WITH R620 — PICK UP AND DROP OFF ALONG R620 — TURN LEFT INTO AND<br>— TURN RIGHT INTO AND ALONG UPLANDS, JERASMUS ST PICK UP AND DROP OFF NEXT<br>IND DROP OFF NEXT TO PICK N PAY - TURN LEFT INTO AND ALONG R620 INTO MARGATE  |
|       | RETURN JOURN  | IEY  |  |
|       | RETURN TO GA  | MALAKHE TOWNSHIP GENERALLY ALONO   | ; THE FORWARD ROUTE IN REVERSE.  |
| 12.30 | KZPRERC27429  | 34 - 1.8 GAMALAKHE TO MARGATE BY WA  | Y OF PORT SHEPSTONE  |
| 12.21 | P200 — PICK UP<br>ONTO MARINE I<br>P196/ MAIN HAF<br>ONTO RYDER S<br>BAZLEY ST - PIC<br>PICK UP & DROO<br>OPPOSITE ZEBI<br>RIGHT ONTO PE<br>MOTORS ETC -<br>SOUTH COAST<br>& DROP OFF AT<br>RD, PROCEED (<br>TO ALEX&ER RI<br>COMMUTERS A<br>AVE 10 — PICK<br>FLAMBOYANT A<br>PICK UP & DRO             | ED TAXI RANK IN GAMALAKHE TOWNSHIP<br>2 & DROP OFF AT IZOTSHA, EMNQAMULEZ<br>DR TO PORT SHEPSTONE) SKOGHEIM - TI<br>DING RD/ NELSON M&ELA DR - PICK UP &<br>TREET, TURN RIGHT ONTO DENNIS SHEF<br>XU P & DROP OFF OPPOSITE OGWINI W/<br>P OFF OPPOSITE BATTERY CENTRE - REI<br>TA, LIGU REGIONAL OFFICE, NASH SERVIU<br>B, TURL EFT ONTO ROUND - ABOUT, PR<br>PICK UP & DROP OFF OPOSITE SOUTH (<br>MALL PICK UP & DROP OFF ZONE - PICK (<br>MALL PICK UP & DROP OFF ZONE - PICK (<br>MALL PICK UP & DROP OFFICE, NASH SERVIU<br>TURN LEFT ONTO MARINE DR PICK UP &<br>SHELLY BEACH, OPPOSITE ESKOM, SUR<br>TURN RIGHT ONTO WINGATE AVE/SEA<br>NTO WARTSK/ LAWENSKI DR, TURN LEFT<br>D, TURN RIGHT ONTO WINGATE AVE/SEA<br>KWAMASINENGE SETTLEMENT - RETUR<br>UP & DROP OFF COMMUTERS EN ROUTE<br>VE 3, WATTLE RD, FIR AVE, TURN RIGHT<br>TO JELLICO / TEDDER ST, TURN LEFT<br>C POFF OPPOSITE MARGATE MIDDLE SCHO |  |
| 12.31 | KZPRERC27430  | 32 - 1.6 GAMALAKHE TO PORT SHEPSTON  | E  |
|       | FORWARD JOU   |  |  |
|       | FROM MARGAT<br>RIGHT ONTO UJ<br>WARTSKI DRIVE<br>AVE, TURN LEF<br>LEFT INTO & AL<br>QUARRY RD, TI<br>AVE TURN RIGH<br>ALONG TEDDEF<br>SEASLOPES, M.<br>DR TURN RIGH<br>DROP NEXT TO<br>CONNOR ST, TI<br>SHEPSTONE JU  | E, MARGATE - GAMALAKHE TAXI ASSOCI/<br>PL&S / ERASMUS RD - PICK UP COMMUTE<br>: – PICK UP & DROP OFF NEXT TO PICK N<br>T INTO & ALONG ALEX&ER AVE - PICK UP<br>ONG QUARRY RD, PROCEED TO EXT 8 PI<br>IRN RIGHT INTO & ALONG WINGATE AVE,<br>IT INTO & ALONG LOUIS BOTHA AVE , TUR<br>AVE, TURN RIGHT INTO & ALONG ROOSI<br>ARGATE HOSPITAL, SHOPRITE, PROCEEL<br>INTO & ALONG REO - PICK UP & DROP C<br>PORT SHEPSTONE HIGH SCHOOL, PORT<br>IRN LEFT INTO & ALONG REVNOLDT ST.<br>INGR / SENIOR PRIMARY / SUID NATAL HI  | GAMALAKHE TAXIS PROCEED TO MARGATE USING ANY APPROVED ROUTE TO MARGATE &<br>ITION'S TAXIS, PICK UP PASSENGERS FROM MARGATE TOWN USING MARINE DR, TURN<br>RS OPPOSITE PRICE & PRIDE, SHOPRITE, MARGATE POLICE STATION, PROCEED TO<br>PAY, - TURN LEFT ONTO ROOSEVELDT ST, TURN RIGHT INTO & ALONG TEDDER/ JELLICOE<br>& DROP OFF EN ROUTE - TURN RIGHT INTO & ALONG SEASLOPES / WINGATE AVE, TURN<br>CKUP & DROP OFF BEYOND / AT OR NEAR THE TESTING GROUND, RETURN STILL USING<br>TURN LEFT INTO & ALONG BOBBY LOCK, TURN RIGHT INTO & ALONG JELLICOE / TEDDER<br>N RIGHT INTO & ALONG BOBBY LOCK, TURN RIGHT ONTO LINKS RD, TURN LEFT INTO &<br>VITO BOBBY LOCK, TURN RIGHT ONTO LINKS RD, TURN LEFT INTO &<br>SVELDT ST, PROCEED INTO & ALONG WARTSKI DR PICK UP & DROP OFF NEXT TO<br>'TO ERASMUS ST, TURN RIGHT ONTO R102, TURN LEFT INTO & ALONG MARINE<br>SHEPSTONE / HIBISCUS HOSPITAL, UGU WATER SUPPLY - TURN RIGHT INTO & ALONG MARINE<br>URN LEFT INTO & ALONG DENNIS SHEPSTONE ST, PICK UP & DROP OFF OPOSITE PORT<br>GH SCHOOL RETURN TO DENNIS SHEPSTONE ST, TURN LEFT INTO & ALONG RYDER ST,<br>A DR, TURN RIGHT INTO PORT SHEPSTONE TAXI RANK.   |

| ×.   |  | transnart  |                                |   |  |  |
|------|--|--|--------------------------------|---|--|--|
| 23   |  | transport<br>Department:   |                                | GAZETTE   |  |  |
| 2    |  | Transport  |                                | LGKZNG48-2023-MAR   |  |  |
|      | Allowing Suit  | Province of KwaZulu-Natal  |                                | REGION: ALL   |  |  |
| 1)   | Application Nur  | nber: APP0151229   | 2)                             | Gazette Number: LGKZNG48-2023-MAR   |  |  |
| 3)   | Applicant: BC N<br>ID NO. 86022750<br>Association: ZA  |  | 4)                             | Applicant Address:<br>LOT 440 RAY NKONYENI ROAD<br>GAMALAKHE LOCATION<br>WARD 05<br>4240  |  |  |
| 5)   | Existing Licenc<br>ID NO. NOT APP  | e Holder: NOT APPLICABLE<br>PLICABLE   | 6)                             | Existing Licence Holder Address:<br>NOT APPLICABLE  |  |  |
| 7)   | Type of applicat   | tion: NEW OPERATING LICENCE  | 8)                             | Operating Licence Number: NOTAVAILABLE  |  |  |
| 9)   | Vehicle Type: M  | IINIBUS  | -,<br>10)                      | 1 X 15 (SEATED) + 0 (STANDING)  |  |  |
| 11)  | Region: UGU-O  | GWINI  |                                |   |  |  |
| 12.1 | 2100HE11008Z1  | 0054980 - 4. PORT SHEPSTONE TO JOHANNESBURG.   |                                |   |  |  |
|      |  |  |                                | TURN WINKELSPRUIT TO UMBUMBULU TO PIETERMARITZBURG TO<br>T TO WANDERERS STREET TAXI RANK JOHANNESBURG AND   |  |  |
| 12.2 | 2100HE21004R1  | 0054976 - PORT SHEPSTONE TO DURBAN   |                                |   |  |  |
|      | ROAD TO OFF L  | ONE ALONG RYDER STREET JOINING R102 TO HIBBERDENI<br>OAD ISIPHINGO, REUNION, WEMA TO BROOK STREET 61, /<br>STONE TAXI RANK RYDER STREET.                 | E LOAD H<br>AND RET            | HIBBERDENE, FAFA, UMKOMAAS, AMANZIMTOTI JOINING JOURNEY<br>FURN TO PORT SHEPSTONE OFFLOAD, UMTHWALUME, HIBBERDENE   |  |  |
| 12.3 | 2100HE3202US1  | 10054979 - PORT SHEPSTONE TO MTATA   |                                |   |  |  |
|      | PORT SHEPSTONE TAXI RANK TO MANDELA DRIVE ALONG N2 IZINGOLWENI: HARDING- KOKSTAD OFF LOAD MT AYLIFF, QUMBU, TSOLO, MT FREE TO<br>UMTATA TO MADERIA STREET, AND RETURN TO PORT SHEPSTONE. OFF LOAD PADDOCK, MURCHISON, BOBOYI, MARBURG BATES DIRECT TO PORT<br>SHEPSTONE TAXI RANK. |  |                                |   |  |  |
| 12.4 | 22067A22066O1  | 0054977 - 2. PORT SHEPSTONE TO UMZINTO   |                                |   |  |  |
| 12.5 | PORT SHEPSTC   | DNE TAXI RANK ALONG RYDER STREET JOINING R102 TO H<br>DNE TAXI RANK OFF LOAD FAFA, HIBBERDENE DIRECT TO<br>20198009 - PORT SHEPSTONE TO KOKSTAD.         |                                | EN JOINING SEZELA ROAD TO UMZINTO TAXI RANK RETURN TO<br>HEPSTONE TAXI RANK.  |  |  |
|      | FORWARD ROU  |  |                                |   |  |  |
|      | NO PICK UP ON  |  |                                | HT INTO NELSON MANDELA DRIVE PROCEED, TURN RIGHT INTO N2<br>MAIN ROAD RIGHT INTO HOPE STREET PROCEED TURN RIGHT INTO  |  |  |
|      | RETURN ROUTE   | Ξ.   |                                |   |  |  |
|      | PROCEED PASS   | ED TAXI RANK KOKSTAD LEFT INTO HOPE STREET LEFT IN<br>5 MURCHISON, BHOBHOYI, MARBURG TURN LEFT INTO NE<br>KI RANK PORT SHEPSTONE AND OFFLOAD PASSENGERS. | ITO MAIN<br>LSON MA            | N ROAD JOIN R56, NO PICK UP ON THE ROAD TURN LEFT INTO N2,<br>ANDELA DRIVE TURN LEFT INTO RYDER STREET AND INTO   |  |  |
| 12.6 | K2NPR32000882  | 20L98017 - PORT SHEPSTONE TO BIZANA.   |                                |   |  |  |
|      | FORWARD ROU  | TE.  |                                |   |  |  |
|      | QUALITY STREE<br>PASSENGERS (  | ET AND RIGHT INTO OSCAR NERO STREET, TURN LEFT INT   | O N2 PR                        | TT INTO NELSON MANDELA DRIVE PROCEED TURN LEFT INTO<br>ROCEED AND TURN RIGHT INTO R61 NO PICKING UP OF<br>PELEPELE PROCEED ALONG R61 AND LEFT INTO APPROVED TAXI  |  |  |
|      | RETURN ROUTE   | Ξ.   |                                |   |  |  |
|      | TAXI RANK TUR  |  | O STREE                        | ICKING UP PASSENGERS BEFORE REACHING PORT SHEPSTONE<br>ET AND TURN LEFT INTO QUALITY STREET, PROCEED TURN RIGHT<br>IPPROVED TAXI RANK PORT SHEPSTONE AND OFF LOAD.  |  |  |
| 12.7 | K2NPR32000882  | 20L98049 - PORT SHEPSTONE TO LUSIKISIKI.   |                                |   |  |  |
|      | FORWARD ROU  | TE.  |                                |   |  |  |
|      | QUALITY STREE<br>BHUKUZINI PRO   | ET PROCEED TURN RIGHT INTO OSCAR NERO STREET ANI   | D TURN L                       | GHT INTO NELSON MANDELA DRIVE, PROCEED TURN LEFT INTO<br>LEFT N2, PROCEED ALONG R61 NO PICK UP ON THE ROAD, PASS AT<br>WAGWAMBU, PHAMATHOU, THANDATHO, SAINT ELIZABETH  |  |  |
|      | RETURN ROUTE   | Ξ.   |                                |   |  |  |
|      | PROCEED AND<br>LEFT INTO R620<br>N2 PROCEED, 1   | PASS AT REDOUBT, LUKHOLO, PELEPELE, SEA VIEW, POR<br>), PASS MARGATE PASS SHELLY BEACH TURN LEFT INTO F  | T EDWAR<br>R103 IZO<br>QUALITY | E ROAD, PROCEED ALONG R61 NO PICK UP AT FLAGSTAFF, BIZANA<br>RD, TONGASI, SOUTH BROOM TURN RIGHT INTO ALFODAVE TURN<br>ITSHA ROAD TURN RIGHT INTO R61 PROCEED AND TURN LEFT INTO<br>Y STREET TURN RIGHT INTO NELSON MANDELA DRIVE, PROCEED<br>ONE AND OFF LOAD. |  |  |



transport Department: Transport Province of KwaZulu-Natal GAZETTE

LGKZNG48-2023-MAR REGION: ALL

12.8 K2NPR32000882OL98065 - PORT SHEPSTONE TO UMZIMKHULU.

FORWARD ROUTE.

FROM APPROVED TAXI RANK PORT SHEPSTONE INTO RYDER STREET TURN RIGHT INTO NELSON MANDELA DRIVE PROCEED TURN RIGHT INTO N2 AND PROCEED ALONG NO PICKING UP PASSENGERS, TURN RIGHT INTO R56 PROCEED AND PASS AT MBIZWENI HOSPITAL, PASS AT RIETVLEI PROCEED TO APPROVED TAXI RANK UMZIMKHULU AND OFF LOAD PASSENGERS.

RETURN ROUTE.

FROM APPROVED TAXI RANK UMZIMKHULU TURN INTO R56 PROCEED ALONG R56 TURN LEFT INTO N2 PROCEED PASS HARDING PROCEED PASS AT IZINGOLWENI, MURCHISON, BHOBHOYI, MARBURG, PROCEED AND TURN LEFT INTO NELSON MANDELA DRIVE TURN LEFT INTO RYDER STREET AND INTO APPROVED TAXI RANK PORT SHEPSTONE NO PICKING UP OF PASSENGERS ON THE ROUTE TO PORT SHEPSTONE.

| Department:<br>Transport<br>Province of KwaZulu-Natal         1)       Application Number: APP0151230         3)       Applicant: BC NJAKAZI<br>ID NO. 8602275688088         Association: ZAMOKUHLE TAXI ASSSOCIATION (PORT SHEPS)         5)       Existing Licence Holder: NOT APPLICABLE<br>ID NO. NOT APPLICABLE         7)       Type of application: NEW OPERATING LICENCE         9)       Vehicle Type: MINIBUS | 6)<br>8)<br>10)<br>HIBBERDENE  | LGKZNG48-2023-MAR<br>REGION: ALL<br>Gazette Number: LGKZNG48-2023-MAR<br>Applicant Address:<br>LOT 440 RAY NKONYENI ROAD<br>GAMALAKHE LOCATION<br>WARD 05<br>4240<br>Existing Licence Holder Address:<br>NOT APPLICABLE<br>Operating Licence Number: NOTAVAILABLE<br>1 X 15 (SEATED) + 0 (STANDING) |  |  |  |  |
|---|--|---|--|--|--|--|
| Province of KwaZulu-Natal         1)       Application Number: APP0151230         3)       Applicant: BC NJAKAZI<br>ID NO. 8602275688088<br>Association: ZAMOKUHLE TAXI ASSSOCIATION (PORT SHEPS         5)       Existing Licence Holder: NOT APPLICABLE<br>ID NO. NOT APPLICABLE         7)       Type of application: NEW OPERATING LICENCE         9)       Vehicle Type: MINIBUS                                   | 4)<br>6)<br>8)<br>10)<br>HIBBERDENE  | Gazette Number: LGKZNG48-2023-MAR<br>Applicant Address:<br>LOT 440 RAY NKONYENI ROAD<br>GAMALAKHE LOCATION<br>WARD 05<br>4240<br>Existing Licence Holder Address:<br>NOT APPLICABLE<br>Operating Licence Number: NOTAVAILABLE<br>1 X 15 (SEATED) + 0 (STANDING)                                     |  |  |  |  |
| <ol> <li>Applicant: BC NJAKAZI<br/>ID NO. 8602275688088<br/>Association: ZAMOKUHLE TAXI ASSSOCIATION (PORT SHEPS</li> <li>Existing Licence Holder: NOT APPLICABLE<br/>ID NO. NOT APPLICABLE</li> <li>Type of application: NEW OPERATING LICENCE</li> <li>Vehicle Type: MINIBUS</li> </ol>   | 4)<br>6)<br>8)<br>10)<br>HIBBERDENE  | Applicant Address:<br>LOT 440 RAY NKONYENI ROAD<br>GAMALAKHE LOCATION<br>WARD 05<br>4240<br>Existing Licence Holder Address:<br>NOT APPLICABLE<br>Operating Licence Number: NOTAVAILABLE<br>1 X 15 (SEATED) + 0 (STANDING)  |  |  |  |  |
| <ul> <li>ID NO. 8602275688088<br/>Association: ZAMOKUHLE TAXI ASSSOCIATION (PORT SHEPS</li> <li>5) Existing Licence Holder: NOT APPLICABLE<br/>ID NO. NOT APPLICABLE</li> <li>7) Type of application: NEW OPERATING LICENCE</li> <li>9) Vehicle Type: MINIBUS</li> </ul>  | 6)<br>6)<br>8)<br>10)<br>HIBBERDENE  | LÖT 440 RAY NKONYENI ROAD<br>GAMALAKHE LOCATION<br>WARD 05<br>4240<br>Existing Licence Holder Address:<br>NOT APPLICABLE<br>Operating Licence Number: NOTAVAILABLE<br>1 X 15 (SEATED) + 0 (STANDING)  |  |  |  |  |
| <ul> <li>7) Type of application: NEW OPERATING LICENCE</li> <li>9) Vehicle Type: MINIBUS</li> </ul>   | 8)<br>10)<br>HIBBERDENE  | Existing Licence Holder Address:<br>NOT APPLICABLE<br>Operating Licence Number: NOTAVAILABLE<br>1 X 15 (SEATED) + 0 (STANDING)  |  |  |  |  |
| 9) Vehicle Type: MINIBUS  | 10)  | 1 X 15 (SEATED) + 0 (STANDING)  |  |  |  |  |
| 9) Vehicle Type: MINIBUS  | 10)  |   |  |  |  |  |
|   | HIBBERDENE   | TURN WINKELSPRIJIT TO UMBUMBULU TO PIETERMARITZBURG TO  |  |  |  |  |
| 11) Region: UGU-OGWINI  | HIBBERDENE   | TURN WINKELSPRUIT TO UMBUMBULU TO PIETERMARITZBURG TO   |  |  |  |  |
| 12.1 2100HE11008Z10054980 - 4. PORT SHEPSTONE TO JOHANNESBURG.  |  | TURN WINKELSPRUIT TO UMBUMBULU TO PIETERMARITZBURG TO   |  |  |  |  |
| PORT SHEPSTONE TAXI RANK TO RYDER STREET JOINING R102 TO<br>N3 WEST JOHANNESBURG, INTO AND ALONG HARROW ROAD, ANDE<br>RETURN.   |  |   |  |  |  |  |
| 12.2 2100HE21004R10054976 - PORT SHEPSTONE TO DURBAN  |  |   |  |  |  |  |
| PORT SHEPSTONE ALONG RYDER STREET JOINING R102 TO HIBBEF<br>ROAD TO OFF LOAD ISIPHINGO, REUNION, WEMA TO BROOK STREE<br>TO PORT SHEPSTONE TAXI RANK RYDER STREET.   | RDENE LOAD H<br>T 61, AND RET  | IIBBERDENE, FAFA, UMKOMAAS, AMANZIMTOTI JOINING JOURNEY<br>'URN TO PORT SHEPSTONE OFFLOAD, UMTHWALUME, HIBBERDENE   |  |  |  |  |
| 12.3 2100HE3202US10054979 - PORT SHEPSTONE TO MTATA   |  |   |  |  |  |  |
| PORT SHEPSTONE TAXI RANK TO MANDELA DRIVE ALONG N2 IZING<br>UMTATA TO MADERIA STREET, AND RETURN TO PORT SHEPSTONE.<br>SHEPSTONE TAXI RANK.   | PORT SHEPSTONE TAXI RANK TO MANDELA DRIVE ALONG N2 IZINGOLWENI- HARDING- KOKSTAD OFF LOAD MT AYLIFF, QUMBU, TSOLO, MT FREE TO<br>UMTATA TO MADERIA STREET, AND RETURN TO PORT SHEPSTONE. OFF LOAD PADDOCK, MURCHISON, BOBOYI, MARBURG BATES DIRECT TO PORT<br>SHEPSTONE TAXI RANK. |   |  |  |  |  |
| 12.4 22067A22066O10054977 - 2. PORT SHEPSTONE TO UMZINTO  |  |   |  |  |  |  |
| PORT SHEPSTONE TAXI RANK ALONG RYDER STREET JOINING R102<br>PORT SHEPSTONE TAXI RANK OFF LOAD FAFA, HIBBERDENE DIREC  | 2 TO HIBBERDI<br>CT TO PORT SH   | EN JOINING SEZELA ROAD TO UMZINTO TAXI RANK RETURN TO<br>IEPSTONE TAXI RANK.  |  |  |  |  |
| 12.5 K2NPR32000882OL98009 - PORT SHEPSTONE TO KOKSTAD.  |  |   |  |  |  |  |
| FORWARD ROUTE.  |  |   |  |  |  |  |
| FROM APPROVED TAXI RANK PORT SHEPSTONE INTO RYDER STRE<br>NO PICK UP ON N2 PROCEED AND TURN INTO R56 PROCEED AND JC<br>APPROVED TAXI RANK KOKSTAD AND OFFLOAD PASSENGERS.   |  |   |  |  |  |  |
| RETURN ROUTE.   |  |   |  |  |  |  |
| FROM APPROVED TAXI RANK KOKSTAD LEFT INTO HOPE STREET LE<br>PROCEED PASS MURCHISON, BHOBHOYI, MARBURG TURN LEFT INT<br>APPROVED TAXI RANK PORT SHEPSTONE AND OFFLOAD PASSENGI   | TO NELSON MA   | I ROAD JOIN R56, NO PICK UP ON THE ROAD TURN LEFT INTO N2,<br>INDELA DRIVE TURN LEFT INTO RYDER STREET AND INTO   |  |  |  |  |
| 12.6 K2NPR32000882OL98017 - PORT SHEPSTONE TO BIZANA.   |  |   |  |  |  |  |
| FORWARD ROUTE.  |  |   |  |  |  |  |
| FROM APPROVED TAXI RANK PORT SHEPSTONE INTO RYDER STRE<br>QUALITY STREET AND RIGHT INTO OSCAR NERO STREET, TURN LEF<br>PASSENGERS ON THE ROUTE PROCEED ALONG R61 PASS SEA VIEV<br>RANK IN BIZANA AND OFF LOAD.  | FT INTO N2 PR  | OCEED AND TURN RIGHT INTO R61 NO PICKING UP OF  |  |  |  |  |
| RETURN ROUTE.   |  |   |  |  |  |  |
| FROM APPROVED TAXI RANK BIZANA TURN INTO R61 PROCEED ALC<br>TAXI RANK TURN LEFT INTO N2 PROCEED TURN RIGHT INTO OSCAR<br>INTO NELSON MANDELA DRIVE AND TURN LEFT INTO RYDER STREE   | R NERO STREE   | T AND TURN LEFT INTO QUALITY STREET, PROCEED TURN RIGHT   |  |  |  |  |
| 12.7 K2NPR32000882OL98049 - PORT SHEPSTONE TO LUSIKISIKI.   |  |   |  |  |  |  |
| FORWARD ROUTE.  |  |   |  |  |  |  |
| FROM APPROVED TAXI RANK PORT SHEPSTONE ALONG RYDER ST<br>QUALITY STREET PROCEED TURN RIGHT INTO OSCAR NERO STREE<br>BHUKUZIN PROCEED AND PASS AT NHLEZI, FLAGSTAFF, PLANGWE<br>HOSPITAL PROCEED TURN LEFT INTO APPROVED TAXI RANK LUSIK   | ET AND TURN L<br>NI, NKONZO, M   | EFT N2, PROCEED ALONG R61 NO PICK UP ON THE ROAD, PASS AT   |  |  |  |  |
| RETURN ROUTE.   |  |   |  |  |  |  |
| FROM APPROVED TAXI RANK LUSIKISIKI TURN LEFT INTO R61 NO PI<br>PROCEED AND PASS AT REDOUBT, LUKHOLO, PELEPELE, SEA VIEW<br>LEFT INTO R620, PASS MARGATE PASS SHELLY BEACH TURN LEFT I<br>N2 PROCEED, TURN RIGHT INTO OSCAR NERO STREET TURN LEFT<br>AND TURN LEFT INTO RYDER STREET INTO APPROVED TAXI RANK F   | /, PORT EDWA<br>INTO R103 IZO<br>INTO QUALITY  | RD, TONGASI, SOUTH BROOM TURN RIGHT INTO ALFODAVE TURN<br>TSHA ROAD TURN RIGHT INTO R61 PROCEED AND TURN LEFT INTO<br>' STREET TURN RIGHT INTO NELSON MANDELA DRIVE, PROCEED  |  |  |  |  |



transport Department: Transport Province of KwaZulu-Natal GAZETTE

LGKZNG48-2023-MAR REGION: ALL

12.8 K2NPR32000882OL98065 - PORT SHEPSTONE TO UMZIMKHULU.

FORWARD ROUTE.

FROM APPROVED TAXI RANK PORT SHEPSTONE INTO RYDER STREET TURN RIGHT INTO NELSON MANDELA DRIVE PROCEED TURN RIGHT INTO N2 AND PROCEED ALONG NO PICKING UP PASSENGERS, TURN RIGHT INTO R56 PROCEED AND PASS AT MBIZWENI HOSPITAL, PASS AT RIETVLEI PROCEED TO APPROVED TAXI RANK UMZIMKHULU AND OFF LOAD PASSENGERS.

RETURN ROUTE.

FROM APPROVED TAXI RANK UMZIMKHULU TURN INTO R56 PROCEED ALONG R56 TURN LEFT INTO N2 PROCEED PASS HARDING PROCEED PASS AT IZINGOLWENI, MURCHISON, BHOBHOYI, MARBURG, PROCEED AND TURN LEFT INTO NELSON MANDELA DRIVE TURN LEFT INTO RYDER STREET AND INTO APPROVED TAXI RANK PORT SHEPSTONE NO PICKING UP OF PASSENGERS ON THE ROUTE TO PORT SHEPSTONE.

|      |   | <b>transport</b> Department: Transport Province of KwaZulu-Natal  |  | GAZETTE<br>LGKZNG48-2023-MAR<br>REGION: ALL   |
|------|---|---|--|---|
| 1)   | Application Nun   | nber: APP0151189  | 2)   | Gazette Number: LGKZNG48-2023-MAR   |
| 3)   | Applicant: PS M<br>ID NO. 80111503<br>Association: NC   | 348083  | 4)   | Applicant Address:<br>827 WHITE CITY<br>TERROR LEKOTA STREET<br>STEADVILLE<br>3373  |
| 5)   | Existing Licence<br>ID NO. NOT APP  | ∋ Holder: NOT APPLICABLE<br>′LICABLE  | 6)   | Existing Licence Holder Address:<br>NOT APPLICABLE  |
| 7)   | Type of applicat  | ion: NEW OPERATING LICENCE  | 8)   | Operating Licence Number: NOTAVAILABLE  |
| 9)   | Vehicle Type: M   | INIBUS  | 10)  | 1 X 13 (SEATED) + 0 (STANDING)  |
| 11)  | Region: UTHUK   | ELA   |  |   |
| 12.1 | 827 TERROR LEI<br>START AT 827 TI<br>06:17 U-TURN B/<br>SOLOMON MAHI<br>NO.2680 PICK UI<br>THOKOZA SHOP<br>TURN LEFT TO F<br>HELPMEKAAR R | ACK TO HARRY GWALA AVENUE AND TURN LEFT TO WAL<br>ANGU TURN RIGHT TO GOVERN MBHEKI DRIVE TURN LE<br>9 XIDS TIME 06:35 PROCEED STRAIGHT ON OLIVER THA<br>CONTINUE DRIVING STRAIGHT TOWARDS HELPMEKAAF<br>OURTH STREET AND JOIN SECOND AVENUE AT LIMIT HI<br>OAD DRIVE ACROSS N11 TO JOIN SHEPTON ROAD TO M | E ONTO MAT<br>TER SISUL<br>EFT TO JOIN<br>AMBO DRIVI<br>R ROAD TUR<br>LL COMBIN<br>KHAMBA PF | THEW GONIWE AVENUE AT HOUSE NO.914 PICK-UP 4 KIDS TIME<br>U STREET AT HOUSE NO.774 PICK UP 2 KIDS TIME 06:20AM TO<br>N OLIVER THAMBO DRIVE NEXT TO BONGANE TARVEN AT HOUSE<br>E AT HOUSE NO.12983 PICK UP 3 KIDS TIME 06:40 NEXT TO<br>RN LEFT TO HELPMEKKAAR ROAD TURN RIGHT TO THIRD AVENUE<br>ED SCHOOL DROP OFF 10 KIDS TIME 07:00AM TURN RIGHT TO<br>RIMARY SCHOOL DROP OFF 4 KIDS TIME 07:00AM TURN RIGHT TO<br>OLUNTIL 12:00PM, THEN MY WAY BACK HOME IS REVERSING THE |

|             |   | transport<br>Department:<br>Transport<br>Province of KwaZulu-Natal  |        | GAZETTE<br>LGKZNG48-2023-MAR<br>REGION: ALL  |
|-------------|---|---|--------|--|
| 1)          | Application Num   | nber: APP0151242  | 2)     | Gazette Number: LGKZNG48-2023-MAR  |
| 3)          | Applicant: SS N<br>ID NO. 62032657<br>Association: INA  |   | 4)     | Applicant Address:<br>1907 INANDA ROAD<br>WARD 11<br>NEWLANDS WEST<br>4037                                     |
| 5)          | Existing Licence<br>ID NO. 48122352   | 9 Holder: K NGCOBO<br>223082  | 6)     | Existing Licence Holder Address:<br>33 TRENSHILL<br>WARD 37<br>NEWLANDS WEST<br>DURBAN<br>4037                 |
| 7)          | Type of applicat  | ion: NORMAL TRANSFER  | 8)     | Operating Licence Number: LGKZN1403002922  |
| <b>)</b> )  | Vehicle Type: M   |   | 10)    | 1 X 15 (SEATED) + 0 (STANDING)   |
| 11)<br>12.1 | Region: GREATI  | ER NORTH<br>0049212 - 1.5 EMTSHEBHENI TO DURBAN VIA CONC  |        |  |
|             | CONGO TO DURBAN<br>FROM THE STARTING POINT AT EMSTHEBHENI TAXI RANK ON M25/MR93, ALONG MR93 AROUND THE CIRCLE, TURNING RIGHT INTO M27, ALONG M27<br>TURNING RIGHT INTO UN-NAMED ROAD AND PROCEED TO CONGO AND RETURN ALONG THE SAME ROUTE TURNING LEFT INTO M27, ALONG M27,<br>TURN LEFT INTO MR93, ALONG MR93, INTO KWAMASHU HIGHWAY (M25), INTO NORTH COAST ROAD (R12), INTO UMGENI ROAD,-(INTO SOLDIER'S WA'<br>AND PROCEED TO SOLDIER'S WAY TAXI RANK), OR (RIGHT INTO LEOPOLD STREET, RIGHT INTO WARWICK AVENUE, INTO CENTENARY ROAD, AND<br>PROCEED TO CENTENARY ROAD TAXI RANK), OR (RIGHT INTO LEOPOLD STREET, RIGHT INTO WARWICK AVENUE, INTO CENTENARY ROAD, AND<br>PROCEED TO CENTENARY ROAD TAXI RANK).<br>ALTERNATIVELY<br>UMGENI ROAD,-(LEFT INTO ARGYLE ROAD, RIGHT INTO BRICKHILL ROAD, INTO POINT ROAD, RIGHT INTO BAY TERRACE, RIGHT INTO STANGER<br>STREET, LEFT INTO ORDNANCE ROAD, LEFT INTO SOLDIER'S WAY, RIGHT INTO QUEEN STREET, RIGHT INTO FIELD STREET AND PROCEED TO<br>SOLDIER'S WAY TAXI RANK), SOLDIER'S WAY, RIGHT INTO QUEEN STREET, INTO WISSEL STREET, LEFT INTO LEOPOLD STREET, RIGHT INTO<br>WARWICK AVENUE, INTO CENTENARY ROAD AND PROCEED TO CENTENARY ROAD TAXI RANK, SOLDIER'S WAY, RIGHT INTO POINT ROAD TAXI RANK. SOLDIER'S WAY RIGHT INTO PORCEED TO<br>SOLDIER'S WAY TAXI RANK), SOLDIER'S WAY, RIGHT INTO WARWICK AVENUE, INTO CENTENARY ROAD AND PROCEED TO<br>RUSSEL STREET, LEFT INTO LEOPOLD STREET, RIGHT INTO WARWICK AVENUE, INTO CENTENARY ROAD AND PROCEED TO CENTENARY ROAD TAXI<br>RANK. RIGHT INTO LEOPOLD STREET, RIGHT INTO WARWICK AVENUE, RIGHT INTO SOLDIER'S WAY AND PROCEED TO<br>SOLDIER'S WAY TAXI RANK. |   |        |  |
| 2.2         | 22060A21004R00049215 - EMTSHEBHENI TO DURBAN VIA NAMIBIA (INANDA):<br>NAMIBIA TO DURBAN<br>FROM THE STARTING POINT AT EMTSHEBHENI TAXI RANK ON M25/MR93, ALONG MR93 AROUND THE CIRCLE, PROCEED STRAIGHT PASSING INANDA<br>POLICE STATION, ALONG NEWLANDS EXPRESS WAY, TURNING INTO F16 TREE ROAD, ALONG F16 TREE ROAD, TURNING LEFT INTO AN UN-NAMED<br>ROAD TO NAMIBIA, CONTINUE ALONG AN UN-NAMED ROAD, TURN RIGHT INTO F16 TREE ROAD, RIGHT INTO NEWLANDS EXPRESS WAY, ALONG<br>NEWLANDS EXPRESS WAY, INTO MR93, ALONG MR93, INTO KWAMASHU HIGHWAY (M25), ALONG M25, TURN RIGHT INTO N2, ALONG N2, LEFT INTO<br>M21 OFF-RAMP, CONTINUE ALONG THE OFF-RAMP TO THE INTERSECTION WITH M19 (UMGENI ROAD), LEFT INTO M19, INTO UMGENI ROAD (R102),<br>ALONG UMGENI ROAD AND CONTINUE AS PER (1.4) OR (1.5) ABOVE.   |   |        |  |
| 12.3        | 22060A21004R00049216 - INANDA TO DURBAN<br>INANDA GLEBE/ NAMIBIA/ MASTEBHINI/ NONHLANHLA'S PLACE FROM EMTSHEBHENI TAXI RANK ON M25/MR93, ALONG THE M25, PASSING THE<br>TRAFFIC CIRCLE, INTO NEWLANDS EXPRESS WAY (P138), PASSING INANDA POLICE STATION-(INTO EMASTEBHISINI OR TURN LEFT INTO BHEKUZULU<br>DRIVE, ALONG BHEKUZULU DRIVE, TURN LEFT INTO A ROAD LEADING TO NAMIBIA AND RETURN TURNING TO BHEKUZULU DRIVE OR TURNING LEFT<br>INTO ITHENDE DRIVE PASSING THE FIRST LEFT, TURNING LEFT JUST BEFORE ETHEMBENI BUTCHERY, ALONG THIS ROAD UNTIL THE T-JUNCTION<br>WITH BHEKUZULU DRIVE, TURN LEFT INTO BHEKUZULU DRIVE, RIGHT INTO P138 AND PROCEED TO TAXI RANK IN EMTSHEBHENI ON M25/MR93.  |   |        |  |
| 12.4        | 22060A21004R00049217 - EMTSHEBHENI TO UMHLANGA ROCKS :<br>FROM EMTSHEBHENI TAXI RANK ON M25/MR93, ALONG MR93, INTO KWAMASHU HIGHWAY (M25), ALONG THE M25, LEFT INTO THE N2, ALONG THE N2<br>LEFT INTO AN OFF-RAMP TO THE M41, RIGHT INTO THE M41, ALONG THE M41, LEFT INTO AN OFF-RAMP TO UMHLANGA ROCKS DRIVE, LEFT INTO<br>UMHLANGA ROCKS DRIVE, INTO LIGHTHOUSE ROAD, LEFT INTO TANAGER WAY TO AN APPROVED TAXI RANK ON TANAGER WAY.   |   |        |  |
| 12.5        | 22060A21004R00049218 - INANDA TO DURBAN<br>FROM ANY OF THE ABOVE ROUTES IN 1 TO DURBAN: VIA SPHAGHETTI JUNCTION.<br>INTO MR93, ALONG MR93, INTO KWAMASHU HIGHWAY (M25), ALONG M25 TURN RIGHT INTO THE N2, ALONG THE N2, LEFT INTO THE N3 ON RAMP,<br>ALONG THE N3, INTO OLD DUTCH ROAD ? (LEFT INTO CENTENARY ROAD AND PROCEED TO CENTENARY ROAD TAXI RANK) OR (INTO ALICE STREET<br>RIGHT INTO SOLDIERS WAY AND PROCEED TO SOLDIERS WAY TAXI RANK AND RETURN AS FOLLOWS:<br>RETURN ROUTES:<br>4.1. FROM CENTENARY ROAD TAXI RANK RETURN TO WESTERN FREEWAY, M3 AND RETURN TO STARTING POINT ALONG THE SAME ROUTE IN<br>REVERSE.<br>4.2. FROM SOLDIERS WAY TAXI RANK INTO PINE STREET AND PROCEED TO THE WESTERN FREEWAY (N3) AND RETURN TO THE STARTING POINT AS<br>IN 4.1<br>5. FROM ANY OF THE ABOVE STARTING POINTS TO DURBAN : VIA NORTH COAST ROAD:<br>INTO MR93, ALONG THE MR93, INTO KWAMASHU HIGHWAY (M25), ALONG M25, INTO NORTH COAST ROAD, INTO UMGENI ROAD AND CONTINUE AS<br>PER(14) 08 (15), DBOVE.  |   |        |  |
| 12.6        | 22060A21004R0<br>FROM EMTSHEE<br>LEFT INTO AN O<br>UMHLANGA ROC<br>RETURN ROUTE<br>UMHLANGA ROC<br>FROM AN APPR(<br>UMHLANGA ROC<br>ALTERNATE 1<br>RIGHT INTO THE<br>(M25), RIGHT INT<br>ALTERNATE 2<br>UMHLANGA ROC<br>INTO MR93 AND<br>RESTRICTION  | RIGHT INTO THE ON-RAMP TO THE M41, ALONG THE M41, LEFT INTO THE N2, ALONG THE N2, LEFT INTO THE OFF-RAMP TO KWAMASHU HIGHWAY<br>(M25), RIGHT INTO KWAMASHU HIGHWAY, ALONG M25, INTO MR93, AND PROCEED TO EMTSHEBHENI TAXI RANK ON M25/MR93.<br>ALTERNATE 2<br>UMHLANGA ROCKS DRIVE, RIGHT INTO BLACKBURN ROAD, RIGHT INTO NORTH COAST ROAD, INTO KWAMASHU HIGHWAY (M25), ALONG THE M25,<br>INTO MR93 AND PROCEED TO EMTSHEBHENI TAXI RANK ON M25/MR93.<br>RESTRICTION<br>NO SETTING DOWN OF PASSENGERS ON UMHLANGA ROCKS DRIVE AND BLACKBURN ROAD ON RETURN LEG, PASSENGERS TO BE DROPPED OFF |        |  |
| 12.7        |   | 0049220 - PUTCO DEPORT TO DURBAN VIA MSHAY  | AZAFE. |  |
|             |   | RIGHT BEFORE DEPART, PROCEED ALONG THE N  |        | AMSHAYAZAFE (OLD CASSIM STORE), PROCEED ALONG THAT<br>ND RETURN TURNING RIGHT INTO M25 AND PROCEED AS IN (1.4) |

-

|       |   | transport  |   | GAZETTE  |
|-------|---|--|---|--|
| 22    |   | Department:  |   | •••  |
|       |   | Transport  |   | LGKZNG48-2023-MAR  |
|       | Santane State   | Province of KwaZulu-Natal  |   | REGION: ALL  |
| 12.8  | PUTCO DEPORT<br>MEMEORIAL/KW<br>JUST AFTER TH                 | AMAWULA, TURN LEFT INTO A ROAD O<br>E SPORTS GROUND, CONTINEU PASSIN   | SHEBHENI TAXI RANK ON M25/MR93, ALONG M2<br>PPOSITE THE ROAD LEADING TO THE OLD PUTG<br>IG KWASAWOTI, AT THE T-JUNCTION TURN RIG<br>SING THE SPORTS GROUND, TURN LEFT INTO M2                                       | O DEPORT, ALONG THIS ROAD TURNING LEFT<br>TPROCEEDING UNTIL THE T-JUNCTION                                       |
| 12.9  | FROM EMTSHEE<br>AMATIKWE(SS),<br>ALONG N2, LEF                | AND RETURN ALONG M27, TURN LEFT  | G MR93, AROUND THE CIRCLE, PROCEED TURN<br>INTO MR93, ALONG MR93, INTO KWAMASHU HIG<br>LEFT INT INTO INANDA ROAD, ALONG INANDA R  | HWAY(M25), ALONG M25, RIGHT INTO N2,   |
| 12.10 | 2206OA21004R0   | 0049210 - NYONI THWELENYE TO DURB  | AN  |  |
|       | PROCEED ALON<br>KWAMASHU HIG                                  | NG ALONG ROAD TO NYONI THWELENYI<br>SHWAY(M25), ALONG M25, RIGHT INTO 1  | IND THE CIRCLE, TURNING RIGHT INTO M27, ALC<br>E, AND RETURN TO M27, ALONG M27, UET INTO<br>HE N2, LEFT INTO INANDA ROAD(M21) OFF-RAM<br>I COAST ROAD, INTO UMGENI ROAD AND CONTII                                  | MR93, ALONG MR93, INTO MR936, INTO<br>P, LEFT INTO INANDA ROAD, ALONG INANDA                                     |
| 12.11 | 2206OA21004R0   | 0049213 - EMSTHEBHENI TO DURBAN V  | IA EMACHOBENI (INANDA) / GWALA'S HOUSE  |  |
|       | POLICE STATIO   |  | ANK ON M25/MR93, ALONG MR93,AROUND THE C<br>138), ALONG NEWLANDS EXPRESS WAY, TURNI   |  |
|       | RETURN.   |  |   |  |
|       | RETURN ALONG<br>N2,LEFT INTO M<br>INTO NORTH CO               | NEWLANDS EXPRESS WAY, INTO MR9<br>125 OFF-RAMP, (LEFT INTO M21 (INANDA   | NDS EXPRESS WAY, PROCEED ALONG NEWLAN<br>3, ALONG MR93, INTO KWAMASHU HIGHWAY (M2<br>. ROAD), ALONG M21, INTO SEA COW LAKE ROAD<br>)FF-RAMP, TURN LEFT INTO M19 (UMGENI ROAD  | 25), ALONG M25, RIGHT INTO N2, ALONG<br>D, RIGHT INTO NORTH COAST ROAD, RIGHT                                    |
| 12.12 | 2206OA21004R0   | 0049214 - NGONGWENI TO DURBAN  |   |  |
|       | P138, TURING R<br>CONTINUE ALOI<br>OFFICE BUILDIN             | IGHT AFTER PASSING EMASTEBHENI, C<br>NG THE ROAD TURNING RIGHT INTO OL<br>IG AND CONTINUE PASSING ZIMELENI S   | , ALONG MR93 PASSING THE TRAFFIC CIRCLE IN<br>CONTINUE ALONG THE ROADP138, TURNING RIG<br>D MACHOBENI ROAD, ALONG OLD MACHOBENI<br>STORE CONTINUE PASSING VUSUKUKHANYA PR<br>PROCEED TO EMTSHEBHENI TAXI RANK ON M2 | HT AFTER PASSING EMASTEBHÌSINI,<br>ROAD, TURN LEFT NEAR THE OLD POST<br>IMARY SCHOOL. AT THE T-JUNCTION WITH M27 |
| 12.13 | 2206LS2206OA0   | 0049231 - RETURN ROUTES: DURBAN T  | O INANDA (EMTSHEBHENI TAXI RANK)  |  |
|       | INTO KWAMASH<br>THE FORWARD                                   | IU HIGHWAY (M25), INTO MR93 AND PRO  | LD STREET, INTO ALBERT STREET, INTO UMGEN<br>DCEED TO EMTSHEBHENI TAXI RANK AND TO AI   | I ROAD (R102) INTO NORTH COAST ROAD,<br>NY OF THE STARTING POINTS MENTIONED IN                                   |
|       | OR  |  |   |  |
|       |   |  | TREET, INTO CANNONGATE ROAD INTO THE N3,<br>), ALONG THE M25AND PROCEED AS IN (1.4.) AB   |  |
| 12.14 | 2206LS2206OA0   | 0049232 - FROM CENTENARY ROAD TAX  | KI RANK.  |  |
|       |   |  | LEFT INTO ALBERT STREET INTO UMGENI ROAL<br>I TAXI RANK AND TO ANY OF THE STARTING PO   |  |
|       | OR  |  |   |  |
|       |   |  | GHT INTO LEOPOLD STREET, INTO CANONGATE<br>MASHU HIGHWAY (M25), ALONG THE M25 AND PI  |  |
| 12.15 | 2206OA21004R0   | 0049208 - 1. MTSEBHENI TO DURBAN VI  | A EKUKHANYENI.  |  |
|       | ALONG M27 AND<br>ALONG M25, RIC                               | 3HENI TAXI RANK(DESPATCHING POINT<br>D PROCEED INTO EKUKHANYENI, RETU<br>3HT INTO N2, ALONG THE N2, TURNING  | )ONM25/MR93, ALONG MR93, AROUND THA CIRC<br>RN ALONG M27, TURNING LEFT INTO MR93, ALO<br>LEFT AT THE OFF-RAMP TO M21(INANDA ROAD)<br>MGENI ROAD AND CONTINUE AS PER(1.4) OR (1.                                     | NG MR93, INTO KWAMASHU HIGHWAY(M25),<br>, LEFT INTO INANDA ROAD, INTO SEA COW                                    |
| 12.16 | 2206OA2206LS0   | 0049211 - 1.4 MTSHEBHENI TO DURBAN   | VIA NGOQOKAZI.  |  |
|       | M27, LEFT INTO<br>ROAD)OFF-RAM<br>WAY TAXI RANK<br>TAXI RANK. | RTING POINT AT EMTSHEBHENI TAXI RA<br>MR93/M25, ALONG M25, INTO KWA-MA5<br>IP, LEFT INTO M21, INTO SEA COW LAKE<br>C, OR RIGHT INTO LEOPOLD STREET, RI | NNK ON MR25/MR93,ALONG MR93 AROUND THE (<br>SHU HIGHWAY(M25), TURN RIGHT INTO N2, ALON<br>E ROAD, RIGHT INTO NORTH COAST ROAD, INTO<br>GHT INTO WARWICK AVENUE, INTO CENTENARY                                      | IG THE N2, TURN LEFT INTO THE M21 (INANDA<br>SOLDIER'S WAY AND PROCEED TO SOLDIER'S                              |
| 12.17 |   | 15 - EMTSHEBHENI/ MVABA, OGODWEN   |   |  |
|       | RIGHT TO UNNA<br>LEFT TO M25, P<br>WAY AND PROC               | MED ROAD TO OGODWENI, RETURN BA<br>ICK UP PASSENGERS, RIGHT TO N2, LE  | IMALO, RIGHT TO MVABA ROAD, RIGHT TO JOHN<br>ACK ON UNNAMED ROAD, RIGHT TO JOHN NXUM<br>FT TO INANDA ROAD, INTO SEA COW LAKE ROAI<br>RIGHT TO LEOPOLD STREET, RIGHT TO WARWI  | IALO ROAD, RIGHT TO MAFUKUZELA HIGHWAY<br>D, RIGHT NORTH COAST ROAD, INTO SOLDIERS                               |



GAZETTE

LGKZNG48-2023-MAR

**REGION: ALL** 

12.18 KZPRERC2716964 - EMTSHEBHENI/ ETAFULENI TO DURBAN

FROM EMTSHEBENI TAXI RANK RIGHT TO M27 PICK UP PASSENGERS, RIGHT TO UNNAMED ROAD, PICK UP PASSENGERS, RIGHT TO UNNAMED ROAD AGAIN, RIGHT TO UNNAMED ROAD AGAIN, LEFT TO UNNAMED ROAD, PICK UP PASSENGERS, RETURN BACK ON UNNAMED ROAD, LEFT TO UNNAMED ROAD, PICK UP PASSENGERS, RETURN BACK ON UNNAMED ROAD TO THE AREA CALLED MPUMALANGA 1 PICK UP PASSENGERS, INTO MPUMALANGA 2 PICK UP PASSENGERS, LEFT TO M27, PICK UP PASSENGERS, LEFT TO M25, PICK UP PASSENGERS, RIGHT TO 2, LEFT TO INANDA ROAD, (M21), OFFRAMP, LEFT TO INANDA ROAD, INTO SEA COW LAKE ROAD, RIGHT TO NORTH COAST ROAD, INTO UMGENI ROAD, INTO SOLDIERS WAY AND PROCEED INTO SOLDIERS WAY TAXI RANK.

| 2       | Department:<br>Transport<br>Province of KwaZulu-Natal  |                                 | LGKZNG48-2023-MAR<br>REGION: ALL   |  |  |  |
|---------|--|---------------------------------|--|--|--|--|
| )       | Application Number: APP0151244   | 2)                              | Gazette Number: LGKZNG48-2023-MAR  |  |  |  |
| 1       | Applicant: FS TENZA<br>ID NO. 7111305552083<br>Association: BEKEZELA TAXI OWNERS ASSOCIATION   | 4)                              | Applicant Address:<br>PO BOX 42788<br>ST FAITHS<br>PORT SHEPSTONE<br>4642                                      |  |  |  |
|         | Existing Licence Holder: NOT APPLICABLE<br>ID NO. NOT APPLICABLE   | 6)                              | Existing Licence Holder Address:<br>NOT APPLICABLE   |  |  |  |
| )       | Type of application: NEW OPERATING LICENCE   | 8)                              | Operating Licence Number: NOTAVAILABLE   |  |  |  |
| )<br>1) | Vehicle Type: MINIBUS<br>Region: UGU-OGWINI  | 10)                             | 1 X 15 (SEATED) + 0 (STANDING)   |  |  |  |
| 2.1     | 22067A22067A00052413 - ST FAITHS TO PORT SHEPSTONE   |                                 |  |  |  |  |
|         | FROM APPROVED TAXI RANK IN ST FAITHS TURN INTO P68/1 AND IN<br>PORT SHEPSTONE. OFFLOAD, LOAD AND RETURN ALONG THE FOR  |                                 |  |  |  |  |
| 2.2     | 22067A22067A00052414 - ENQANQALA TO PORT SHEPSTONE   |                                 |  |  |  |  |
|         | FROM APPROVED TAXI RANK IN ENQANQALA TURN INTO D921, PRO<br>ALONG P68/1, INTO P68/2. PROCEED ALONG P68/2, INTO P3-1 INTO /<br>ALONG THE FORWARD ROUTE IN REVERSE.  |                                 |  |  |  |  |
| 2.3     | 22067A22067A00052415 - EMVUZANA TO PORT SHEPSTONE  |                                 |  |  |  |  |
|         | FROM APPROVED TAXI RANK IN EMVUZANA INTO A2366 AT THE T-JUNCTION TURN RIGHT INTO D1115 OR INTO D945 AND / OR PROCEED WITH D11<br>INTO P68/2. PROCEED ALONG INTO P68/2, INTO P3-1, INTO AN APPROVED TAXI RANK IN PORT SHEPSTONE. OFFLOAD, LOAD AND RETURN ALONG<br>THE FORWARD ROUTE IN REVERSE.  |                                 |  |  |  |  |
| 2.4     | 22067A22067A00052417 - EMVUZANA TO PORT SHEPSTONE  |                                 |  |  |  |  |
|         | FROM APPROVED TAXI RANK IN EMVUZANA INTO A2366 AT THE T-JUNCTION TURN RIGHT INTOD1115 OR INTO D945 AND / OR PROCEED WITH D11<br>INTO P68/2, PROCEED ALONG INTO P68/2, INTO P3-1, INTO AN APPROVED TAXI RANK IN PORT SHEPSTONE. OFFLOAD, LOAD AND RETURN ALONG<br>THE FORWARD ROUTE IN REVERSE.   |                                 |  |  |  |  |
| 2.5     | 22067A22067A00052418 - NYAMANDE TO PORT SHEPSTONE  |                                 |  |  |  |  |
|         | FROM APPROVED TAXI RANK IN NYAMANDE INTO D859, AT THE T-J<br>JUNCTION TURN RIGHT INTO P68/2, PROCEED ALONG P68/2, INTO F<br>RETURN ALONG FORWARD ROUTE IN REVERSE.   | UNCTION TURN<br>P3-1 INTO APPRO | INTO A2899. PROCEED ALONG A2899 INTO A2900 AND AT THE TO<br>DVED TAX RANK IN PORT SHEPSTONE. OFFLOAD, LOAD AND |  |  |  |
| 2.6     | 22067A22067A00052419 - ST. FAITHS MISSION TO PORT SHEPSTONE  |                                 |  |  |  |  |
|         | FROM APPROVED TAXI RANK IN ST. FAITHS MISSION TURN RIGHT INTO D925, INTO A2337, INTO A2337, INTO D1054, INTO A2331, INTO P68/2 INTO P<br>INTO APPROVED TAXI RANK IN PORT SHEPSTONE. OFFLOAD, LOAD AND RETURN ALONG THE FORWARD ROUTE IN REVERSE.   |                                 |  |  |  |  |
| 2.7     | 22067A22067A00052420 - MAHLOMENYAMA TO PORT SHEPSTONE  |                                 |  |  |  |  |
|         | FROM APPROVED TAXI RANK IN MAHLOMENYAMA INTO A2384 INTO, P68/2, INTO P3-1, INTO APPROVED TAXI RANK IN PORT SHEPSTONE. OFFLOAD, LOAD AND RETURN ALONG THE FORWARD ROUTE IN REVERSE.   |                                 |  |  |  |  |
| 2.8     | 22067A22067A00052421 - NQCAZOLO TO PORT SHEPSTONE  |                                 |  |  |  |  |
|         | APPROVED TAXI RANK IN NQCAZOLO PROCEED ALONG D933 ROAD A2338 ROAD, INTO D923 AT THE T-JUNCTION TURN LEFT INTO P68/1, PROCEED ALONG P68/1 INTO P68/2, INTO P3-1, INTO APPROVED TAXI RANK TAXI RANK IN PORT SHEPSTONE. OFFLOAD, LOAD AND RETURN ALONG FORWARE ROUTE IN REVERSE.  |                                 |  |  |  |  |
| 2.9     | 22067A22067A00052422 - EMABHELENI TO PORT SHEPSTONE  |                                 |  |  |  |  |
|         | FROM APPROVED TAX RANK IN EMABHELENI PROCEED ALONG D92<br>P68/2, INTO P3-1, INTO APPROVED TAXI RANK IN PORT SHEPSTONE  |                                 |  |  |  |  |
| 2.10    | 22067A22067A00052423 - MAWULENI TO PORT SHEPSTONE  |                                 |  |  |  |  |
|         | FROM MAWULENI TO PORT SHEPSTONE: FROM APPROVED TAXI R/<br>THE T-JUNCTION, TURN RIGHT INTO P68/1, INTO P68/2. PROCEED A<br>OFFLOAD, LOAD AND RETURN ALONG FORWARD ROUTE IN REVER  | ALONG P68/2 IN1                 |  |  |  |  |
| 2.11    | 2206F12206LS10119263 - GUBHUZA TO DURBAN.  |                                 |  |  |  |  |
|         | FROM GUBHUZA ON ROAD D1054 TO ITS JUNCTION WITH D924 BECOMING D923 TO ITS JUNCTION WITH P68/1 BECOMING P68/2 TO ITS JUNCTION WITH N2 (TOLL ROAD) ALONG THE N2 LEFT M4 (CHIEF ALBERT LUTHULI FREEWAY) LEFT TO MOORE ROAD OFF RAMP, ALONG MOORE ROAD RIGHT INTO WARWICK AVENUE, LEFT INTO ETNA LANE AND PROCEED TO THE RANK IN ETNA LANE AND RETURN. |                                 |  |  |  |  |
|         | RESTRICTION: RESTRICTED FROM PICKINGUP ON THE INRWARD JO<br>DURBAN AND RESTRICTEDE FROM SETTING DOWN ON THE OUTW/<br>INTERSECTION.   |                                 |  |  |  |  |
| 2.12    | 2206LS22067A10052412 - ST WILLIAMS TO PORT SHEPSTONE   |                                 |  |  |  |  |
|         |  |                                 |  |  |  |  |

|      |  | <b>transport</b> Department: Transport Province of KwaZulu-Natal |     | GAZETTE<br>LGKZNG48-2023-MAR<br>REGION: ALL            |
|------|--|--|-----|--|
| 1)   | Application Nun  | nber: APP0151254   | 2)  | Gazette Number: LGKZNG48-2023-MAR                      |
| 3)   | Applicant: MR S<br>ID NO. 71012455<br>Association: BE  |  | 4)  | Applicant Address:<br>P.O BOX 397<br>BERGVILLE<br>3350 |
| 5)   | Existing Licence<br>ID NO. NOT APP   | Holder: NOT APPLICABLE   | 6)  | Existing Licence Holder Address:<br>NOT APPLICABLE     |
| 7)   | Type of applicat   | ion: NEW OPERATING LICENCE                                       | 8)  | Operating Licence Number: NOTAVAILABLE                 |
| 9)   | Vehicle Type: M  | INIBUS   | 10) | 1 X 15 (SEATED) + 0 (STANDING)                         |
| 11)  | Region: UTHUK  | ELA  |     |  |
| 12.1 | 2203AU21001900047649 - MASWAZINI TO BERGVILLE<br>MASWAZNIN TAXI RANK STRAIGHT WITH P1359, TURN RIGHT TO P340, LEFT TO KINGSWAY, TURN RIGHT TO TATHAM ROAD, TURN LEFT TO WEST<br>STREET, TURN LEFT TO BERGVILLE TAXI RANK AND RETURN TO THE SAME ROUTE. |  |     |  |

|       |  | <b>transport</b> Department: Transport Province of KwaZulu-Natal   |                        | GAZETTE<br>LGKZNG48-2023-MAR<br>REGION: ALL  |  |
|-------|--|--|------------------------|--|--|
| 1)    | Application Nur  | nber: APP0151256   | 2)                     | Gazette Number: LGKZNG48-2023-MAR  |  |
| 3)    | Applicant: H MH<br>ID NO. 60102058<br>Association: MA  |  | 4)                     | Applicant Address:<br>P.O BOX 3214<br>MADADENI<br>NEWCASTLE<br>2951  |  |
| 5)    | Existing Licence<br>ID NO. NOT APP   | e Holder: NOT APPLICABLE<br>PLICABLE   | 6)                     | Existing Licence Holder Address:<br>NOT APPLICABLE   |  |
| 7)    | Type of applicat   | ion: NEW OPERATING LICENCE   | 8)                     | Operating Licence Number: NOTAVAILABLE   |  |
| 9)    | Vehicle Type: M  | INIBUS   | 10)                    | 1 X 15 (SEATED) + 0 (STANDING)   |  |
| 11)   | Region: AMAJU  | BA   |                        |  |  |
| 12.1  | FROM NEWCAS  | 1057627 - NEWCASTLE TO LADYSMITH.<br>TLE APPROVED TAXI RANK PROCEED ACROSS TERMINL<br>TER ALLEN STREET, TURN RIGHT TO N11 JOIN CRAWCH<br>: ROUTE TO NEWCASTLE. | JS STREET<br>IAW STREE | ENTER VOORTREKKER STREET TURN LEFT AT KIRKLAND STREET,<br>T, TURN LEFT ENTER LADYSMITH APPROVED TAXI RANK RETURN   |  |
| 12.2  | FROM NEWCAS  | 0057662 - NEWCASTLE TO NORMANDEEN<br>TLE TAXI RANK EXIT WITH TERMINUS STREET TURN LEF<br>TH ROAD P39 TO NORMANDIEN PICK AND DROP RETURI                        |                        | THERLAND STREET TURN RIGHT WITH SCOTT STREET TO  |  |
| 12.3  | 2100F52202EN1<br>FROM NEWCAS<br>TURN RIGHT TO  | 0057626 - NEWCASTLE TO ESTCOURT<br>TLE APPROVED TAXI RANK, TURN RIGHT AT VOORTREK<br>N11, TURN LEFT TO HELPMEKKAR, TURN TO PETERS R                            | KER, TURN<br>OAD, TURN | LEFT TO KIRKLAND STREET, TURN RIGHT ENTER ALLEN STREET,<br>RIGHT TO COLENSE ROAD, TURN LEFT TO R103, ENTER<br>RT TAXI RANK. RETURN WITH THE SAME ROUTE TO NEWCASTLE. |  |
| 12.4  | 2100F522068T1007628 - NEWCASTLE TO PITERMARIZEBURG.<br>FROM NEWCASTLE APPROVED TAXI RANK PROCEED ACROSS TERMINUS STREET, ENTER VOORTREKKER STREET, TURN LEFT TO KIRKLAND<br>STREET, TURN RIGHT ENTER ALLEN STREET, TURN LEFT TO N11, TURN LEFT TO HELPMEKKAR ROAD, TURN RIGHT TO PETERS ROAD THROUGH<br>INDUSTRIAL, TURN RIGHT TO COLENSO ROAD, TURN RIGHT TON3, TURN LEFT TO CHURCH STREET, TURN LEFT TO EAST STREET ENTER<br>PIETERMARITZBURG APPROVED TAXI RANK. RETURN WITH THE SAME ROUTE TO NEWCASTLE.   |  |                        |  |  |
| 12.5  | 2100F522076I10057639 - NEWCASTLE TO NONGOMA<br>MADADENI TO SECTION 6 IN NEWCASTLE TO NONGOMA.<br>FROM MADADENI SECTION 6 PROCEED STRAIGHT TO CAVAN FARM ROBOT, TURN LEFT ROAD INTERSECTION ENTER P483 ROAD, VIA OSIZWENI TO<br>UTRECHT, TURN RIGHT AT UTRECHT ROAD INTERSECTION ENTER R34 ROAD PROCEED STRAIGHT VIA NHLAZADELO SCHOOL, TURN LEFT AT BLOOD<br>RIVER ENTER R33 AND R34 TO VRYHEID PROCEED STRAIGHT AT CROSS ROADS BEFORE REACHING VRYHEID ON REACHING R34 ROAD PROCEED<br>STRAIGHT VIA BHEKUZULU TOWNSHIP ENTER R69 ROAD LOUWSBURG, PROCEED STRAIGHT VIA DRIEFONTEIN, VIA CORONATION, TURN RIGHT<br>ENTER R618 ROAD VIA NGOME FOREST, VIA BENEDICT HOSPITAL TO NONGOMA TOWN PROCEED STRAIGHT ENTER NONGOMA TAXI RANK, RETURN<br>SAME ROUTE TO MADADENI SECTION 6 AND NEWCASTLE.                                |  |                        |  |  |
| 12.6  | 2100F52207GY10057636 - NEWCASTLE TO NQUTU<br>FROM APPROVES TAXI RANK IN NEWCASTLE PROCEED STRAIGHT ACROSS TERMINUS STREET INTO VOORTREKKER STREET, TURN LEFT AT<br>KIRKLAND STREET, TURN RIGHT AT ALLEN STREET PROCEED STRAIGHT, VIA ARBOR PARK SUBURB, TURN LEFT ENTER N11 ROAD THEN TURN<br>RIGHT INTO P483 ROAD VIA OSIZWENI ROAD TO UTRECHT, TURN RIGHT AT UTRECHT ROAD INTERSECTION ENTER R34 ROAD. PROCEED STRAIGHT<br>AT BLOOD RIVER CROSSROAD PROCEED ACROSS R33 ROAD ENTER P54 ROAD TO NQUTHU APPROVED TAXI RANK DESTINATION, RETURN SAME<br>ROUTE TO NEWCASTLE.  |  |                        |  |  |
| 12.7  | 2100F52207I010057635 - NEWCASTLE TO MONDLO<br>FROM APPROVED TAXI RANK IN NEWCASTLE PROCEED STRAIGHT ACROSS TERMINUS STREET INTO VOORTREKKER STREET, TURN LEFT AT<br>KIRKLAND STREET, TURN RIGHT AT ALLEN STREET PROCEED STRAIGHT, VIA ARBOR PARK SUBURB. TURN LEFT ENTER N11 ROAD, TURN RIGHT<br>INTO P483 ROAD VIA OSIZWENI TO UTRECHT, TURN RIGHT AT UTRECHT ROAD INTERSECTION ENTER ROAD R34 ROAD. PROCEED STRAIGHT AT<br>BLOOD RIVER PROCEED STRAIGHT ACROSS R33 ROAD ENTER P54 ROAD TO NQUTHU, TURN LEFT AT KWAGRACE SHOPPING CENTRE PROCEED<br>STRAIGHT ON THAT ROAD ENTER MONDLO. TURN LEFT TO MONDLO TAXI RANK. RETURN SAME ROUTE TO NEWCASTLE.  |  |                        |  |  |
| 12.8  | 2100F52207J510057625 - NEWCASTLE (MADADENI 6) TO VRYHEID<br>FROM NEWCASTLE TAXI RANK AND FROM MADADENI SECTION 6 TO VRYHEID FROM NEWCASTLE TAXI RANK IN NEWCASTLE PROCEED STRAIGHT<br>ACROSS TERMINUS STREET, INTO VOORTREKKER STREET, TURN LEFT AT KIRKLAND STREET, TURN RIGHT AT ALLAN STREET (MAIN STREET)<br>PROCEED STRAIGHT VIA ARBOR PARK SUBURBS, TURN LEFT ENTER N11 ROAD PROCEED STRAIGHT, TURN RIGHT INTO P483 PROCEED STRAIGHT<br>TURN LEFT AT CAVERN ROBOT TO (PICK UP POINT) SECTION 6 RETURN THE SAME ROAD TO CAVERN ROBOT, TURN LEFT AT ROBOT, ENTER P483<br>ROAD, VIA OSIZWENI TO UTRECHT, TURN RIGHT AT UTRECHT ROAD INTERSECTION ENTER R34 ROAD PROCEED.  |  |                        |  |  |
| 12.9  | 2202BQ2100F500057632 - NEWCASTLE TAXI RANK TO NEWCASTLE TOWNLANDS<br>FROM TAXI RANK INTO TERMINUS STREET TURN LEFT AT VOORTREKKER STREET TURN LEFT INTO KIRKLAND STREET, TURN LEFT INTO ALLEN<br>STREET, PROCEED STRAIGHT TURN RIGHT AT DRAKENSBURG DRIVE PROCEED STRAIGHT, VIA MONTE VISTA, TURN LEFT INTO AQUAMARINE DRIVE,<br>TURN RIGHT INTO AMETHYST ROAD PROCEED STRAIGHT TURN RIGHT AT DRAKENSBURG DRIVE, TURN LEFT INTO VICTORIA ROAD PROCEED<br>STRAIGHT VIA AMAJUBA LODGE, CHECKERS SHOOPING CENTRE, TURN RIGHT AT ROBOT INTO ALLEN STREET PICK AND DROP TO AND FROM.<br>RETURN WITH SAME ROUTE TO NEWCASTLE TAXI RANK.  |  |                        |  |  |
| 12.10 | 2202BQ2100HB10057641 - NEWCASTLE TO PONGOLA<br>FROM NEWCASTLE TAXI RANK PROCEED STRAIGHT ACROSS TERMINUS STREET TURN LEFT AT KIRKLAND STREET TURN RIGHT AT ALLEN STREET<br>(MAIN STREET) PROCEED STRAIGHT TO ARBOR PARK SUBURB TURN LEFT ENTER N11 ROAD, PROCEED STRAIGHT TURN RIGHT INTO R483 TO<br>OSIZWENI, UTRECHT TURN RIGHT AT UTRECHT ROAD INTERSECTION ENTER R34 ROAD PROCEED STRAIGHT TURN LEFT AT BLOODRIVER ROAD<br>INTERSECTION ENTER R33 AND R34 PROCEED STRAIGHT TO STILWATER BY GARAGE TURN RIGHT AT CROSS ROAD BEFORE REACHING VRYHEID<br>PROCEED ON R34 TO BHEKZULU TOWNSHIP ENTER R69 ROAD TO LOUWSBURG TURN LEFT AT ROAD INTERSECTION ENTER N2 ROAD PROCEED STRAIGHT TURN RIGHT AT CROSS TRAIGHT TURN<br>TURN LEFT ENTER N2 ROAD PROCEED STRAIGHT ENTER PONGOLA TAXI RANK RETURN SAME ROUTE TO NEWCASTLE. |  |                        |  |  |
| 12.11 | 2202BQ2202BQ00057642 - NEWCASTLE TO DANNHAUSER<br>FROM NEWCASTLE TAXI RANK ENTER TERMINUS STREET, TURN LEFT AT VOORTREKKER STREET TURN LEFT KIRKLAND STREET, TURN RIGHT INTO<br>ALLEN STREET PROCEED STRAIGHT TO ARBOR PARK SUBURB, TURN RIGHT INTO N11 ROAD PROCEED STRAIGHT TO BALLENGICH TURN LEFT INTO<br>R621 ROAD TO SKOBARIN SETTLEMENT PROCEED STRAIGHT TURN RIGHT ENTER DANNHAUSER TOWN TURN LEFT TO DANNHAUSER APPROVED<br>TAXI RANK, RETURN WITH SAME ROUTE TO NEWCASTLE.   |  |                        |  |  |
| 12.12 | FROM NEWCAS  |  |                        | IKLAND STREET AND TURN LEFT TO 31 ALLEN STREET AND TURN<br>ECHT INTO APPROVED TAXI RANK AND RETURN BACK USING THE  |  |

|       |  | <b>transport</b> Department: Transport Province of KwaZulu-Natal  |  | GAZETTE<br>LGKZNG48-2023-MAR<br>REGION: ALL   |
|-------|--|---|--|---|
| 12.13 | FROM NEWCAS<br>KIRKLAND STRE<br>STRAIGHT, TUR<br>STRAIGHT, TUR<br>PROCEED STRA   | ET, TURN RIGHT AT ALLEN STREET PRO<br>N RIGHT INTO P483 VIA OSIZWENI TO UT<br>N LEFT AT BLOOD RIVER ENTER R33 RO/   | ROSS TERMINUS STREET INTO VOORTREKKE<br>CEED STRAIGHT VIA ARBOR PARK SUBURB, T<br>RECHT, TURN RIGHT AT UTRECHT ROAD INTE<br>AD AND R34 PROCEED STRAIGHT TO VRYHEIL   | RSECTION ENTER R34 ROAD PROCEED   |
| 12.14 | FROM MADADER<br>COLLEGE, MAGE<br>KWASBALI TAVE<br>STRAIGHT TO B<br>INGAGANE ROA<br>(MATUKUSA) RC<br>NEWCASTLE IN   | STRATE OFFICE. OR FROM MADADENI LI<br>IRN (BETWEEN 2 AND 3), TURN LEFT ME'T<br>P GARAGE, AMAJUBA DISTRICT MUNICIF<br>D INTERSECTION. TURN RIGHT AT THE F<br>1800 T PROCEED STRAIGHT TO RAILWAY 3<br>TO ARBOR PARK TOWN HOUSES, PROCE<br>ER STREET PROCEED ACROSS TERMINI  | N LEFT INTO BEER WHOLESALE, TURN RIGHT<br>BRARY, TURN RIGHT TO ROAD INTERSECTIOI<br>HODIST CHURCH, PROCEED TO SECTION 1C<br>PALITY OFFICE, IKHWEZI SECTION/POLICE STA<br>OBOT CROSSING INGAGANE RIVER TO MATU<br>STATION KARBOCHEM. TURN LEFT ENTER RO<br>ED ON ALLEN STREET ENTER NEWCASTLE. T  | N BETWEEN SECTION 2 AND 3, TURN LEFT TO<br>LINIC, KHUZANI SHOPPING CENTRE, PROCEED<br>ATION, TURN RIGHT AT ROBOT, TURN RIGHT TO<br>KUSA NEW TOWNSHIP AT KEYWAY MOTORS   |
| 12.15 | FROM MADADEI<br>BHEKUKUPHIWA<br>TO KWASBALI T.<br>MUNICIPALITY C<br>ROBOT, ENTER<br>TURN ENTER RI<br>N11, TURN RIGH  | A RESTAURANT, LEFT AT EHASHINI STOP<br>AVERN, TURN LEFT AT METHODIST CHU<br>PFICE, INTO IKHWEZI SECTION, TO MAD<br>ROAD 0483 FROM UTRECHT, OSIZWENI T<br>GHT ALLEN STREET AT KEYWAY MOTOR<br>IT AT ALLEN STREET TO NEWCASTLE, PF<br>STREET, PROCEED ACROSS TERMINUS<br>(NSHIP   | SHENI AMHLOPHE TO ENYOKENI SECTION 3, T<br>TO ST JOHN CHURCH, TURN RIGHT TOWARD<br>RCH, TO CLINIC NO.1 AT SECTION 1 TO SECTI<br>ADENI POLICE STATION, TURN RIGHT AT ROB<br>IO NEWCASTLE, TURN RIGHT AT KEYWAY MO   | IS SHOPRITE CENTRE, RIGHT AT CLINIC NO.7,<br>ON1, TURN LEFT AT BP GARAGE, TO AMAJUBA<br>OT, RIGHT AT INGAGANE INTERSECTION<br>TORS TO EMABHODI, PROTECTION SERVICE<br>ON, KARBOCHEM OFF-RAMP TURN LEFT ENTER<br>RKLAND STREET, TURN RIGHT AT  |
| 12.16 | STARTING POIN<br>ENTER N11, TUP<br>STREET ENTER  | T SAME AS ABOVE BUT AT KEYWAY MOT<br>RN RIGHT AT ALLEN STREET TO NEWCAS   | STLE, PROCEED STRAIGHT INTO ARBOR PARK<br>TURN SAME ROUTE TO MADADENI TOWNSHIP   |   |
|       | FOR DEAF, TUR<br>POLICE STATIOI<br>TOWNSHIP, AT I<br>AT ROBOT, PRO<br>OFFICE, VIA KHI<br>MADADENI POLI<br>PROCEED STRA<br>TEXTILE INDUST<br>PROCEED TURN<br>KHUZANI SHOPI  | N LEFT CLINIC NO.5, SECTIONS, VIA NTO,<br>N, TURN RIGHT TO INGAGANE INTERSEC<br>(EWAY MOTORS (MATUKUSA) ROBOT TL<br>CEED. TURN LEFT AT CLINIC 3 SECTION<br>JZANI SHOPPING CENTER, LEFT AT BP G<br>CE STATION ROBOT, PROCEED STRAIG<br>JGHT, TURN AT KEWAY MOTORS INTO A:<br>IRIES OFFLOAD AND LOAD ALL AROUND<br>I LEFT AT CLINIC 3 SECTION 3 VIA KWASI<br>ING CENTER, LEFT AT BP GARAGE VIA 1  | BEKO L. P. SCHOOL, TURN LEFT OR RIGHT AM<br>TION, TURN RIGHT AT THE ROBOT CROSSING<br>IRN RIGHT AT INTERSECTION BETWEEN 5 AND<br>3 VIA KWASIBALI TAVERN, TURN LEFT AT MET<br>ARAGE, VIA MAGISTRATE VIA AMAJUBA DISTF<br>AT TURN RIGHT INTO P483 ROAD TO MATUKUS<br>SIPHEPHE ROAD PROCEED STRAIGHT ENTER<br>TEXTILE INDUSTRIES OR RETURN WITH SAME<br>JALI TAVERN, LEFT AT METHODIST, VIA SECTI                               | D 2 TOWARDS BEER WHOLESALE, TURN LEFT<br>IHODIST, VIA SECTION I, VIA AMAJUBA DISTRICT<br>RICT, VIA IKHWEZI SECTION, TURN RIGHT AT<br>SA NEW SETTLEMENT (PICK AND DROP)<br>ALBERT WESSELS DRIVE TO NEWCASTLE<br>E ROUTE TO MADADENI APPROVED TAXI RANK.<br>ION 1, VIA AMAJUBA DISTRICT OFFICE, VIA<br>I VIA IKHWEZI SECTION, RIGHT AT MADADENI   |
| 12.17 | FROM N SECTIC<br>CLINIC OR RIGH<br>MUZIKAYISE JUI<br>BREWERY VIA V<br>CENTRE. AT RO<br>INGAGANE ROB<br>ROAD. VIA LIGH<br>LEFT AT KIRKLA  | T. TURN RIGHT ENTER M SECTION. TURI<br>NIOR PRIMARY, TURN RIGHT ENTER L SE<br>IRGINIA SUPERMARKET, VIA MADADENI<br>BOT TURN RIGHT ENTER MAIN ROAD P44<br>OT CROSS-OVER INGAGANE RIVER TURI<br>T AND TEXTILE INDUSTRIES EMABHODIN  | ENTER P SECTION ENTER ROAD FROM P1 ST<br>v RIGHT AT ROAD INTERSECTION VIA DEDANG<br>CITION STRAIGHT TURN LEFT ON ROAD BETW<br>LIGHT INDUSTRIES, VIA BINDA HARDWARE MC<br>35 FROM NEWCASTLE TO OSIZWENI, BUFFALC<br>N LEFT AT KEYWAY MOTORS ROBOT INTO ASI<br>I TO NEWCASTLE VIA PROTECTION SERVICE<br>I KER STREET PROCEED ACROSS TERMINUS S   | /EEN SECTION 7 AND SECTION 6 TO MADADENI<br>YOMUHLE TAXI RANK AND COMMUNITY<br>D FLATS AND UTRECHT TO NEWCASTLE AT<br>IPHEPHE ROAD ENTER ALBERT WESSELS   |
| 12.18 | FROM P1 SECTI<br>RIGHT ENCULUI<br>LEFT AT LOKOT<br>INTERSECTION,<br>AT EYETHU MO<br>CENTRE ENTER<br>CRIPPLE CENTF<br>MAGISTRATES (<br>MATUKUSA NECENT<br>EMABHODINI PF<br>VIA KADBRO VE<br>PROCEED STRA<br>TURN LEFT AT K                    | 3ENI ÖR KUSAKUSA ENTER M-SECTION 7<br>HWAYO BRICK & TILE SUPPLY, TURN RIG<br>ENTER ROAD BETWEEN SECTION 7 (L0.)<br>ROAD BETWEEN SECTION 5 MADADENI<br>ROAD BETWEEN SECTION 5 MADADENI<br>RE, VIA CIRCUIT OFFICE, VIA AMAJUBA TE<br>OFFICE, VIA MADADENI POLICE STATION<br>V SETTLEMENT, TURN RIGHT KEYWAY R<br>ROCEED STRAIGHT VIA ENGINE GARAGE<br>HICLE TESTING ENTER HARDWICK STRE<br>IGHT, TURN LEFT KINGS HOTEL ENTER I  | AND SECTION 6, TURN LEFT PROCEED STRAIG<br>ROAD BETWEEN MADADENI HOSPITAL AND SI<br>HOSPITAL, PROCEED STRAIGHT TURN RIGHT<br>ECHNOLOGY CENTRE PROCEED STRAIGHT TL<br>PROCEED STRAIGHT ACROSS ROBOT, TURN<br>DBOT ENTER ASIPHEPHE ROAD PROCEED ST<br>PROCEED STRAIGHT ACROSS 4 WAY STOP   | D STRAIGHT VIA EKHAMDUZE STORE, TURN<br>SECTION PROCEED, STRAIGHT TURN RIGHT, AT<br>SHT, VIA AMAZULU HIGH SCHOOL, TURN LEFT<br>ECTION 6, TURN LEFT AT ZENZELE SHOPPING<br>ENTER ROAD SECTION 5 AND OPEN VELD, VIA<br>JRN LEFT, VIA AMAJUBA COLLEGE, VIA<br>RIGHT ON P483 ROAD, TO NEWCASTLE, VIA<br>RIGHT ON THER ALBERT WESSELS DRIVE, VIA<br>TURN RIGHT AT ROBOT INTO FARADAY STREET,<br>CRESCENT TURN RIGHT AT HARDWICK STREET,<br>I LEFT. ALLEN STREET PROCEED STRAIGHT,  |
| 12.19 | FROM MADADE<br>MUNICIPALITY (<br>METHODIST CHI<br>AT KWAMABO'Y,<br>CLINIC, AND PRI<br>ZENZELE SHOPJ<br>LEFT AT AMAZU<br>ENTERPRISE, TI<br>UTRECHT VIA C<br>RESTAURANT A<br>POST OFFICE ((<br>VIA LONG HOME<br>DEPOT. ON THE<br>DEPOT. ON THE | DFFICES. TURN RIGHT AT BP GARAGE PP<br>URCH. SECTIONS 1 PROCEED STRAIGHT<br>X. VIA EHASHINI STOP. VIA ST HOHN CHU<br>DCEED VIA MADADENI LIBRARY, VIA BEE<br>PING CENTER, TURN RIGHT AND TURN L<br>LU HIGH SCHOOL, TURN RIGHT AT ROAL<br>JRN RIGHT AT MADADENI BREWERY VIA<br>INE MILE STOP, VIA BLAAUBOSCH AREA,<br>DHUBIMFUNDO S. P. SCHOOL AND VIA XC<br>ND HLANGANANI SHOPPING CENTRE, PF<br>SIZWENI) AND S.A.P.S. STATION, TURN I<br>SI SHOUSING, TURN RIGHT AT MATSHEKE<br>THIRD ROAD FROM KHUZANI SHOPPING<br>ER HOUSE, VIA S STAR CENTRE AND FIR | ICCEED STRAIGHT VIA IMBONGOLWENI CHUR<br>AT FOUR WAY STOP ON ROAD BETWEEN RIV<br>RCH, TURN RIGHT AT CHECKERS SHOPPING<br>R WHOLESALE DEPORT, VIA MAZIBUYE TESTI<br>EFT VIA MADADENI HOSPITAL ROAD BETWEEN<br>I INTERSECTION (ROAD BETWEEN SECTION 6<br>MOYOMUHLE TAXI RANK, TURN LEFT AT THE<br>TURN RIGHT AT EMPANGENI, TURN LEFT ENT<br>ILANI HIGH SCHOOL. TURN RIGHT AT KWAMAS<br>ROCEED STRAIGHT, TURN RIGHT AT ROAD INT | ERSIDE HOUSES AND SECTION 3 TURN RIGHT<br>CENTER VIA CLINIC SECTION 3, TURN LEFT AT<br>ING STATION. PROCEED STRAIGHT, AT<br>N SECTION 6 AND MADADENI HOSPITAL, TURN<br>AND SECTION7), VIA MADODA SHOPPING<br>ROBOT ENTER ROAD TO OSIZWENI AND<br>FER OSIZWENI TOWNSHIP (SOUTH), PROCEED<br>SHU STOP. TURN LEFT AT MPHAZIMA<br>TERSECTION VIA OSIZWENI BUSINESS ARE, VIA<br>N LEFT KWAMBHOKO (SAND SUPPLY DEPORT)<br>ENTRE, AND MASKOPHASINI, TURN LEFT AT<br>HOPPING CENTER, TURN RIGHT AT KWA<br>V. LIQUOR STORE. PROCEED STRAIGHT VIA |



GAZETTE

LGKZNG48-2023-MAR

REGION: ALL

12.20 K2NPR32000882OL98657 - MADADENI TO NEWCASTLE MALL.

FROM MADADENI TOWNSHIP IN SECTION 7 ALONG BHUNGANE ROAD PROCEED TO MBALENHLE TRADING STORE, AND RETURN ALONG BHUNGANE STREET, RIGHT TO MP 1, PICK AND DROP, RIGHT TO MP1 STREET, PICK AND DROP, LEFT TO UNNAMED STREET, PICK UP PASSENGERS, RIGHT TO MAD 9 (NKOSI MMJ NGUBANE), PICK UP PASSENGERS, RIGHT TO UNNAMED STREET PICK UP PASSENGERS, RIGHT TO UNNAMED STREET, PICK UP PASSENGERS, LEFT TO MR15 STREET, PICK UP PASSENGERS, RIGHT TO PAPRINCE MANGOSUTHU BUTHELEZI ROAD, LEFT TO PRINCE SHINGANGE ROAD, PICK UP PASSENGERS, RIGHT TO NKOSI BHAMBATHA ROAD, LEFT TO DR. F MDLALOSE STREET, LEFT TO AMAJUBA ROAD, PASS BP PETROL STATION, PASS AMAJUBA DISTRICT MUNICIPALITY OFFICES, RIGHT TO DR. MANDELA ROAD, RIGHT TO PASS PASS KORA, PICK ND ROAD, PICK UP PASSENGERS, RIGHT TO ALLEN STREET, LEFT TO ORAS STREET, LEFT TO AMAJUBA ROAD, PASS BP PETROL STATION, PASS AMAJUBA DISTRICT MUNICIPALITY OFFICES, RIGHT TO DR. MANDELA ROAD, RIGHT TO PASS PASS KORA, PICK AND DROP, LEFT TO N11, RIGHT TO ALLEN STREET, LEFT TO OAK STREET, LEFT TO NEWCASFLE MALL RAXI RANK AND RETURN ON THE SAME ROUTE TO MADADENI.

| ð    |  | <b>transport</b> Department:   |                | GAZETTE  |  |  |
|------|--|--|----------------|--|--|--|
| 4    |  | Transport<br>Province of KwaZulu-Natal   |                | REGION: ALL  |  |  |
| 1)   | Application Nur  | nber: APP0151262   | 2)             | Gazette Number: LGKZNG48-2023-MAR                          |  |  |
| 3)   | Applicant: P.D.<br>ID NO. 5612065<br>Association: OS   |  | 4)             | Applicant Address:<br>P O BOX 51632<br>OSIZWENI            |  |  |
| 5)   | Existing Licenc<br>ID NO. NOT APP  | e Holder: NOT APPLICABLE<br>PLICABLE   | 6)             | 2952<br>Existing Licence Holder Address:<br>NOT APPLICABLE |  |  |
| 7)   | Type of applicat   | tion: NEW OPERATING LICENCE  | 8)             | Operating Licence Number: LGKZN0103000297                  |  |  |
| 9)   | Vehicle Type: M  | IINIBUS  | 10)            | 1 X 13 (SEATED) + 0 (STANDING)                             |  |  |
| 11)  | Region: AMAJU  | BA   |                |  |  |  |
| 12.1 | 2100F62100F500047391 - ENHLOKWENI SCHOOL TO NEWCASTLE (TERMINUS STREET TAXI RANK)<br>FROM ENHLOKWENI SCHOOL OA 1 STREET, TURN LEFT INTO OA 23 STREET, TURN RIGHT INTO OSIZ 2 STREET, TURN LEFT INTO P296 STREET, TURN<br>LEFT INTO MR483, TURN RIGHT INTO ALBERT WESSELS STREET, RIGHT INTO HARDWICK STREET, LEFT INTO HARDING STREET, RIGHT INTO ALLEN<br>STREET, LEFT INTO KIRKLAND STREET, TURN RIGHT INTO VOORTREKKER STREET TO TERMINUS STREET TAXI RANK NEWCASTLE AND RETURN.  |  |                |  |  |  |
| 12.2 | 2100F62100F500   | 0047406 - MANZANA SCHOOL TO NEWCASTLE (TERM  | INUS STREET T  | AXI RANK)  |  |  |
|      | FROM MANZANA SCHOOL ONTO OSIZ 5, LEFT INTO MR483, RIGHT INTO ALBERT WESSELS STREET, RIGHT INTO ALLEN STREET, LEFT INTO KIRKLAND STREET, RIGHT INTO VOORTREKKER STREET TO TERMINUS STREET TAXI RANK NEWCASTLE AND RETURN.   |  |                |  |  |  |
| 12.3 | 2100F62100F500   | 0047410 - DLANGALALA SHOPPING CENTRE TO NEW  | CASTLE (TERMI  | NUS STREET TAXI RANK)                                      |  |  |
|      | FROM DLANGALALA SHOPPING CENTRE, INVERNESS FARM, ONTO OSIZ9 STREET, TURN LEFT INTO OD38 STREET, TURN LEFT INTO OSIZ5 STREET,<br>TURN RIGHT INTO OSIZ2 STREET, TURN LEFT INTO P296 STREET, TURN LEFT INTO MR483, RIGHT INTO ALBERT WESSELS STREET, TURN RIGHT INTO<br>HARDWICK STREET, LEFT INTO HARDING STREET, RIGHT INTO ALLEN STREET, LEFT INTO KIRKLAND STREET, RIGHT INTO VOORTREKKER STREET<br>TO TERMINUS STREET TAXI RANK NEWCASTLE AND RETURN.  |  |                |  |  |  |
| 12.4 | 2100F62100F500   | 0047411 - MEMEZANI STORE TO NEWCASTLE (TERMI   | NUS STREET TA  | XI RANK)   |  |  |
|      | FROM MEMEZANI STORE, JOHNSTONE FARM, TURN RIGHT INTO MR483, TURN RIGHT INTO ALBERT WESSELS STREET, RIGHT INTO HARDWICK<br>STREET, LEFT INTO HARDING STREET, RIGHT INTO ALLEN STREET, LEFT INTO KIRKLAND STREET, RIGHT INTO VOORTREKKER STREET, RIGHT INTO<br>TERMINUS STREET TAXI RANK NEWCASTLE AND RETURN.   |  |                |  |  |  |
| 12.5 | 2100F62100F500   | 0047412 - JAKALASPAN TO NEWCASTLE (TERMINUS S  | STREET TAXI RA | NK)  |  |  |
|      | FROM JAKALASPAN, ENYONINI CHURCH ALONG MR483, LEFT INTO N11 ROAD, RIGHT INTO ALLEN STREET, INTO KIRKLAND STREET, RIGHT INTO<br>VOORTREKKER STREET, RIGHT INTO TERMINUS STREET TAXI RANK NEWCASTLE AND RETURN.  |  |                |  |  |  |
| 12.6 | 2100F57100LX10   | 0047419 - OSIZWENI TO MADADENI   |                |  |  |  |
|      | FROM OSIZWEN   | NI TOWNSHIP ALL UNITS TO MADADENI TOWNSHIP AI  | LL SECTIONS AI | ND RETURN.   |  |  |
| 12.7 | 2202BS2100F50  | 0047416 - OSIZWENI TAXI RANK OB1 TO NEWCASTLE  | (TERMINUS ST   | REET TAXI RANK)  |  |  |
|      | HARDING STRE   | FROM OSIZWENI TAXI RANK OB1 STREET, TURN LEFT INTO MR483, RIGHT INTO ALBERT WESSELS STREET, RIGHT INTO HARDWICK, LEFT INTO<br>HARDING STREET, RIGHT INTO ALLEN STREET, LEFT INTO KIRKLAND STREET, RIGHT INTO VOORTREKKER STREET, RIGHT INTO TERMINUS STREET<br>TAXI RANK NEWCASTLE AND RETURN. |                |  |  |  |
| 12.8 | 2100F62100F500   | 2100F62100F500047389 - KHIZANI TAXI RANK TO NEWCASTLE (TERMINUS STREET TAXI RANK)  |                |  |  |  |
|      | FROM KHIZANI TAXI RANK IN OSIZWENI OSIZ 5 STREET, TURN RIGHT INTO A 075 STREET, TURN RIGHT INTO OSIZ 3 STREET, TURN LEFT INTO ALBERT WESSELS STREET, TURN RIGHT INTO OSIZ 3 STREET, LEFT INTO HARDING STREET, TURN RIGHT INTO HARDING STREET, LEFT INTO HARDING STREET, RIGHT INTO ALBERT WESSELS STREET, TURN RIGHT INTO HARDING STREET, LEFT INTO HARDING STREET, RIGHT INTO ALBERT WESSELS STREET, TURN RIGHT INTO HARDING STREET, LEFT INTO HARDING STREET, RIGHT INTO ALBERT WESSELS STREET, TURN RIGHT INTO HARDING STREET, LEFT INTO HARDING STREET, RIGHT INTO ALBERT WESSELS STREET, TURN RIGHT INTO HARDING STREET, LEFT INTO HARDING STREET, RIGHT INTO ALBERT WESSELS STREET, NTO VOORTREKKER STREET, RIGHT TO TERMINUS STREET TAXI RANK NEWCASTLE AND RETURN. |  |                |  |  |  |

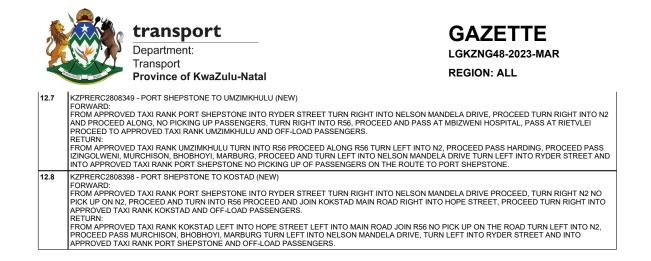
|      |  | <b>transport</b> Department: Transport Province of KwaZulu-Natal  |  | GAZETTE<br>LGKZNG48-2023-MAR<br>REGION: ALL  |
|------|--|---|--|--|
| 1)   | Application Nun  | nber: APP0151265  | 2)   | Gazette Number: LGKZNG48-2023-MAR  |
| 3)   | Applicant: N ZW<br>ID NO. 93030361<br>Association: WA  |   | 4)   | Applicant Address:<br>B879 EKUVUKENI<br>LADYSMITH<br>3370  |
| 5)   | Existing Licence<br>ID NO. NOT APF   | e <b>Holder:</b> NOT APPLICABLE<br><sup>2</sup> LICABLE   | 6)   | Existing Licence Holder Address:<br>NOT APPLICABLE   |
| 7)   | Type of applicat   | tion: NEW OPERATING LICENCE   | 8)   | Operating Licence Number: NOTAVAILABLE   |
| 9)   | Vehicle Type: M  | INIBUS  | 10)  | 1 X 15 (SEATED) + 0 (STANDING)   |
| 11)  | Region: UTHUK  | ELA   |  |  |
| 12.1 | FROM UITVAL T.<br>LEFT TO HELPM<br>BACK TO HELPM<br>CRAWSHAW STI<br>RETURN.<br>ALTERNATIVE: F<br>SGWEJE SECOM<br>EKUNUKENI, TO<br>LYLLE STREET | IEKAAR ROAD, SGWEJE SECONDARY SCHOOL, BACK TO<br>IÆKAAR ROAD TO EKUVUKENI TO WAAIHOEK NOQHAZA<br>REET, TO LYLLE STREET TURN LEFT TO PLAZA TAXI RAI<br>FROM UITVAL TAXI RANK, ESAMBANENI P361, DOUGLAS<br>IDARY SCHOOL BACK TO HELPMEKAAR ROAD, TURN LE<br>WAAIHOEK NOQHAZA, FITTY PARK, BACK TO HELPMEK<br>AND TURN TO PLAZA TAXI RANK (DROP OFF ONLY) BACI | D HELPMEK,<br>, FITTY PAR<br>NK (DROP O<br>MAWENI HI<br>FT TO SOM<br>AAR ROAD, | ORD DOUGLAS, MAHWENI HIGH SCHOOL, EZIHLABATHINI, TURN<br>AAR ROAD TURN LEFT TO SOMSHOEK VAALKOP, SPANDIKRONI,<br>K, BOCK TO HELMEKAAR ROAD, JOIN N11, STRAIGHT TO<br>FF), BACK LYLLE STREET TO ILLING ROAD TAXI RANK AND<br>GH SCHOOL, EZIHLABATHINI, TURN LEFT TO HELPMEKAAR ROAD,<br>SHOEK, SPANDITHON, BACK TO HELPMEKAAR ROAD, TO<br>STEDVILLE (DROP OFF), STRAIGHT TO CRAWSHAW STREET TO<br>STREET TO ILLINGS ROAD TACXI RANK AND RETURN. |
| 12.2 | FROM WAAIHOE<br>LYLLE STREET,<br>ALTERNATIVE :F<br>STREET INTO C.<br>TURN RIGHT TO<br>HOSPITAL BACK  | TO ILLING ROAD TAXI RANK AND RETURN ALONG THE S<br>FROM WAAIHOEK NOQHAZA, TO HELPMEKAAR, TO SHEF<br>F.C.C. BACK TO HYDE STREET AND FAIRDOUGH STREE<br>MURCHISON STREET, TURN LEFT TO ALEXANDRA STRE<br>K TO ILLING ROAD TAXI RANK AND RETURN ALONG THE  | SAME ROUTI<br>STONE ROAT<br>T, LEFT TO<br>EET AND CF                           | AD, TURN LEFT TO FAIRDOUGH STREET, TURN RIGHT TO HYDE<br>EGERTON STREET, RIGHT DIAMANA STREET, CONVENT STREET<br>XOSS MURCHISON TO PORT ROAD, LEFT TO BATTERY STREET , TO  |
| 12.3 | FROM EKUVUKE   | 0055741 - EKUVUKENI TO LADYSMITH<br>ENI, TO WAAIHOEK, NOQHAZA, FITTY PARK TO HELPMEH<br>RANK (DROP OFF), AND BACK TO LYLLE STREET, TO ILL   |  | , STRAIGHT TO CRAWSHAW STREET TO LYLLE STREET, TURN<br>T TAXI RANK AND RETURN ALONG THE SAME ROUTE.  |

|      |   | <b>transport</b> Department: Transport Province of KwaZulu-Natal   |   | GAZETTE<br>LGKZNG48-2023-MAR<br>REGION: ALL  |
|------|---|--|---|--|
| 1)   | Application Nun   | nber: APP0151266   | 2)  | Gazette Number: LGKZNG48-2023-MAR  |
| 3)   | Applicant: N ZW<br>ID NO. 93030361<br>Association: WA   |  | 4)  | Applicant Address:<br>B879 EKUVUKENI<br>LADYSMITH<br>3370  |
| 5)   | Existing Licence<br>ID NO. NOT APP  | Holder: NOT APPLICABLE<br>LICABLE  | 6)  | Existing Licence Holder Address:<br>NOT APPLICABLE   |
| 7)   | Type of applicat  | ion: NEW OPERATING LICENCE   | 8)  | Operating Licence Number: NOTAVAILABLE   |
| 9)   | Vehicle Type: M   | INIBUS   | 10)   | 1 X 15 (SEATED) + 0 (STANDING)   |
| 11)  | Region: UTHUK   | ELA  |   |  |
| 12.1 | FROM UITVAL T<br>LEFT TO HELPM<br>BACK TO HELPM<br>CRAWSHAW STI<br>RETURN.<br>ALTERNATIVE: F<br>SGWEJE SECON<br>EKUNUKENI, TO | EKAAR ROAD, SGWEJE SECONDARY SCHOOL, BACK<br>IEKAAR ROAD TO EKUVUKENI TO WAAIHOEK NOQHAZ<br>REET, TO LYLLE STREET TURN LEFT TO PLAZA TAXI R<br>ROM UITVAL TAXI RANK, ESAMBANENI P361, DOUGLA<br>IDARY SCHOOL BACK TO HELPMEKAAR ROAD, TURN I<br>WAAIHOEK NOQHAZA, FITTY PARK, BACK TO HELPME | TO HELPMEKA<br>ZA, FITTY PARI<br>ANK (DROP OF<br>AS MAWENI HIC<br>LEFT TO SOMS<br>EKAAR ROAD, | RD DOUGLAS, MAHWENI HIGH SCHOOL, EZIHLABATHINI, TURN<br>VAR ROAD TURN LEFT TO SOMSHOEK VAALKOP, SPANDIKRONI,<br>K, BACK TO HELMEKAAR ROAD, JOIN N11, STRAIGHT TO<br>FF), BACK LYLLE STREET TO ILLING ROAD TAXI RANK AND<br>SH SCHOOL, EZIHLABATHINI, TURN LEFT TO HELPMEKAAR ROAD,<br>SHOEK, SPANDITHON, BACK TO HELPMEKAAR ROAD, TO<br>STREDVILLE (DROP OFF), STRAIGHT TO CRAWSHAW STREET TO<br>STREET TO ILLINGS ROAD TACXI RANK AND RETURN. |
| 12.2 | FROM WAAIHOE<br>LYLLE STREET,<br>ALTERNATIVE :F<br>STREET INTO C.<br>TURN RIGHT TO<br>HOSPITAL BACK                           | TO ILLING ROAD TAXI RANK AND RETURN ALONG THE<br>ROM WAAIHOEK NOQHAZA, TO HELPMEKAAR, TO SHI<br>F.C.C. BACK TO HYDE STREET AND FAIRDOUGH STRE<br>MURCHISON STREET, TURN LEFT TO ALEXANDRA ST<br>TO ILLING ROAD TAXI RANK AND RETURN ALONG TH   | E SAME ROUTE<br>EPSTONE ROA<br>EET , LEFT TO<br>REET AND CR                                   | ND, TURN LEFT TO FAIRDOUGH STREET, TURN RIGHT TO HYDE<br>EGERTON STREET, RIGHT DIAMANA STREET, CONVENT STREET<br>OSS MURCHISON TO PORT ROAD, LEFT TO BATTERY STREET , TO   |
| 12.3 | FROM EKUVUKE  | 0055741 - EKUVUKENI TO LADYSMITH<br>:NI, TO WAAIHOEK, NOQHAZA, FITTY PARK TO HELPM<br>RANK (DROP OFF), AND BACK TO LYLLE STREET, TO I  |   | STRAIGHT TO CRAWSHAW STREET TO LYLLE STREET, TURN<br>I TAXI RANK AND RETURN ALONG THE SAME ROUTE.  |

|      |  | <b>transport</b> Department: Transport Province of KwaZulu-Natal                             |        | <b>GAZETTE</b><br>LGKZNG48-2023-MAR<br>REGION: ALL   |
|------|--|--|--------|--|
| 1)   | Application Nur                                      | nber: APP0151270   | 2)     | Gazette Number: LGKZNG48-2023-MAR  |
| 3)   | Applicant: XNR<br>ID NO. 75012154<br>Association: MF |  | 4)     | Applicant Address:<br>P O BOX 74048<br>EDENDALE<br>KWAZULU-NATAL   |
|      |  |  |        | 3201   |
| 5)   | Existing Licence<br>ID NO. NOT APF                   | e Holder: NOT APPLICABLE<br>PLICABLE   | 6)     | Existing Licence Holder Address:<br>NOT APPLICABLE   |
| 7)   | Type of applicat                                     | tion: NEW OPERATING LICENCE  | 8)     | Operating Licence Number: LGKZN0403001964  |
| 9)   | Vehicle Type: M                                      | INIBUS   | 10)    | 1 X 15 (SEATED) + 0 (STANDING)   |
| 11)  | Region: UMGUN  | IGUNDLOVU  |        |  |
| 12.1 | 22068C2100H30  | 0049328 - MPUMUZA TO PIETERMARITZBURG  |        |  |
|      |  |  |        | O ROAD MR & INTO EDENDALE ROAD, RIGHT INTO LONGMARKET<br>O TERMINUS AT CORNER PIETERMARITZ STREET AND BOSHOFF    |
|      |  |  |        | R WEST AN PIETERMARITZ STREETS INTO WEST STREET, RIGHT<br>JZA ROAD INTO DISTRICT ROAD D 1131 TO LADUMA TERMINUS. |
| 12.2 | 2206972100H300                                       | 0049329 - MVUBUKAZI / PAYIPHINI TO PIETERMARIT   | TZBURG |  |
|      | INBOUND ROUT   | E.   |        |  |
|      |  | AZI / PAYIPHINI TERMINUS INTO DISTRICT ROAD D<br>WALK, INTO BERG STREET TO TERMINUS AT CNR ( |        | OM ROAD INTO LAFFAN ROAD LEFT INTO NEVILLE ROAD RIGHT<br>ERG STREETS.  |
|      | OUTBOUND RO  | UTE.   |        |  |
|      |  |  |        | TRIGHT INTO PINE STREET RIGHT INTO MAYOR'S WALK, LEFT<br>CT ROAD D 1135 TO TERMINUS AT MVUBUKAZI / PAYIPHINI.    |

|      |  | <b>transport</b> Department: Transport Province of KwaZulu-Natal                                     |     | GAZETTE<br>LGKZNG48-2023-MAR<br>REGION: ALL  |
|------|--|--|-----|--|
| 1)   | Application Nun                                      | nber: APP0151271   | 2)  | Gazette Number: LGKZNG48-2023-MAR  |
| 3)   | Applicant: XNR<br>ID NO. 75012154<br>Association: MF |  | 4)  | Applicant Address:<br>P O BOX 74048<br>EDENDALE<br>KWAZULU-NATAL   |
| 5)   | Existing Licence<br>ID NO. NOT APP                   | B Holder: NOT APPLICABLE<br>LICABLE  | 6)  | 3201<br>Existing Licence Holder Address:<br>NOT APPLICABLE   |
| 7)   | Type of applicat                                     | ion: NEW OPERATING LICENCE   | 8)  | Operating Licence Number: LGKZN0403001715  |
| 9)   | Vehicle Type: M                                      | INIBUS   | 10) | 1 X 14 (SEATED) + 0 (STANDING)   |
| 11)  | Region: UMGUN  | IGUNDLOVU  |     |  |
| 12.1 | 22068C2100H300                                       | 0049328 - MPUMUZA TO PIETERMARITZBURG  |     |  |
|      |  |  |     | O ROAD MR & INTO EDENDALE ROAD, RIGHT INTO LONGMARKET<br>O TERMINUS AT CORNER PIETERMARITZ STREET AND BOSHOFF    |
|      |  |  |     | R WEST AN PIETERMARITZ STREETS INTO WEST STREET, RIGHT<br>JZA ROAD INTO DISTRICT ROAD D 1131 TO LADUMA TERMINUS. |
| 12.2 | 2206972100H300                                       | 049329 - MVUBUKAZI / PAYIPHINI TO PIETERMARITZBU   | IRG |  |
|      | INBOUND ROUT   | Ε.   |     |  |
|      |  | AZI / PAYIPHINI TERMINUS INTO DISTRICT ROAD D 1135<br>WALK, INTO BERG STREET TO TERMINUS AT CNR OF R |     | OM ROAD INTO LAFFAN ROAD LEFT INTO NEVILLE ROAD RIGHT<br>ERG STREETS.  |
|      | OUTBOUND ROU   | JTE.   |     |  |
|      |  |  |     | RIGHT INTO PINE STREET RIGHT INTO MAYOR'S WALK, LEFT<br>CT ROAD D 1135 TO TERMINUS AT MVUBUKAZI / PAYIPHINI.     |

| 1         | 24                                 | 4  |                       | - ·   |
|-----------|------------------------------------|--|-----------------------|---|
|           |                                    | transport  |                       | GAZETTE   |
| - SA      |                                    | Department:<br>Transport   |                       | LGKZNG48-2023-MAR   |
| 4         | STOREGULAR SULL                    | Province of KwaZulu-Natal  |                       | REGION: ALL   |
| 1)        | Application Nur                    | nber: APP0151272   | 2)                    | Gazette Number: LGKZNG48-2023-MAR   |
| 3)        | Applicant: ZA G                    | AMBUSHE  | 4)                    | Applicant Address:  |
|           | ID NO. 72100354<br>Association: ZA | 451085<br>MOKUHLE TAXI ASSSOCIATION (PORT SHEPS)   |                       | P O BOX 12860<br>MURCHISON  |
| 5)        | Existing Licone                    | e Holder: NOT APPLICABLE   | 6)                    | 4260<br>Existing Licence Holder Address:  |
| 5)        | ID NO. NOT APP                     |  | 6)                    | NOT APPLICABLE  |
|           |                                    |  |                       |   |
| 7)        |                                    |  | 8)                    | Operating Licence Number: NOTAVAILABLE  |
| 9)<br>11) | Vehicle Type: M<br>Region: UGU-O   |  | 10)                   | 1 X 15 (SEATED) + 0 (STANDING)  |
| 12.1      | -                                  | 06 - PORT SHEPSTONE TO DURBAN  |                       |   |
|           | FORWARD ROU                        | TE:  | R STREET              | TURN LEFT INTO DENIS SHEPSTONE STREET AND TURN RIGHT  |
|           | INTO REYNOLD                       | 3 STREET PROCCED AND TURN LEFT INTO CONNER STRE<br>IG R102 AFTER MHLUNGWA BRIDGE TURN RIGHT TO JOIN    | ET, PROC<br>N2, PROC  | EED AND TURN RIGHT INTO AIKEN STREET JOIN R102 NORTH,<br>CEED ALONG AND PASS SCOTTBURGH, PASS UMKOMAAS, PASS  |
|           | AMANZIMTOTI A<br>AT ISIPINGO, RE   | ND TURN LEFT INTO M4, PROCEED ALONG N2 AND TURN<br>EUNION, MEGA CITY, WEMA AND PROCEED ALONG ANF TU    | LEFT INT(<br>JRN RIGH | D M4 OR TURN LEFT INTO JOINER ROAD, PROCEED AND OFF-LOAD<br>T INTO HIMALAYA ROAD AND TURN LEFT JOIN M4 PROCEED  |
|           |                                    | CROSS SMITH (ANTON LEMBEDE STREET), CROSS WEST<br>ROOK STREET OFF-LOAD PASSENGERS.                     | STREET (              | DR PIXLEY KASEME) AND JOIN BROOK STREET, PROCEED TO   |
|           |                                    | ED TAXI RANK 61A BROOK STREET PROCEED AND JOIN W   |                       | ET (DR PIXLEY KASEME) AND PROCEED TURN RIGHT INTO BROAD   |
|           | ALONG N2 PASS                      | S UMTHWALUME, PROCEED TURN LEFT INTO R102, PROCE   | EED PASS              | I LEFT TO M4 SOUTH PROCEED AND JOIN N2 SOUTH, PROCEED<br>HIBBERDENE PROCEED ALONG R102 TURN RIGHT INTO AIKEN  |
|           |                                    | NTO CONNOR STREET AND TURN RIGHT INTO REYNOLD S<br>EED TO APPROVED TAXI RANK PORT SHEPSTONE. NO PIC    |                       | IRN LEFT INTO DENIS SHEPSTONE TURN RIGHT INTO RYDER<br>N THE ROAD BEFORE DESTINATION.   |
| 12.2      | KZPRERC28080<br>FORWARD ROU        | 55 - PORT SHEPSTONE TO UMTATA<br>TE:   |                       |   |
|           | FROM PORT SH                       | EPSTONE TAXI RANK TURN RIGHT INTO MANDELA DRIVE,   |                       | D AND TURN RIGHT INTO N2, PROCEED ALONG PASS<br>TSOLO, MT FRERE PROCEED TO UMTATA INTO MADEIRA STREET   |
|           |                                    | TATA TAXI RANK.  |                       |   |
|           |                                    |  |                       | RIGHT INTO N2 PROCEED ALONG N2 PASS MOUNT FRERE,<br>30YI AND PROCEED, TURN LETT INTO MANDELA DRIVE, PROCEED   |
| 12.3      | _                                  | INTO RYDER STREET INTO APPROVED TAXI RANK IN POP<br>04 - PORT SHEPSTONE TO JOHANNESBURG                | RT SHEPS              | TONE AND OFF-LOAD.  |
| 12.5      | FORWARD ROU                        | TE:  |                       | ET TURN LEFT INTO DENIS SHEPSTON STREET AND TURN RIGHT  |
|           | INTO REYNOLD                       |  | T INTO AI             | KEN STREET, TURN LEFT INTO R102 PROCEED AND TURN RIGHT  |
|           |                                    | ROCEED INTO HARROW ROAD, ANDERSON STREET TO W  |                       |   |
|           | FROM APPROVE                       |  |                       | RG PROCEED TO N3, PROCEED TO PIETERMARITZBURG ALONG<br>ALONG AND TURN LEFT INTO R102 PASS HIBBERDENE, PROCEED   |
|           | TURN RIGHT IN                      |  | HT INTO F             | EYNOLDS STREET LEFT INTO DENIS SHEPSTONE STREET RIGHT   |
| 12.4      | KZPRERC28081<br>FORWARD ROU        | 53 - PORT SHEPSTONE TO UMZINTO   |                       |   |
|           | FROM APPROVE                       | ED TAXI RANK IN PORT SHEPSTONE PROCEED ALONG RY  |                       | ET TURN LEFT INTO DENIS SHEPSTONE STREET, PROCEED AND<br>JRN RIGHT INTO AIKEN STREET, PROCEED TURN LEFT INTO R102.  |
|           | PROCEED AND                        |  |                       | OAD, PROCEED ALONG, PASS EMALANGENI, PROCEED STRAIGHT   |
|           | RETURN:                            |  |                       | D, PROCEED ALONG INTO SEZELA ROAD, TURN RIGHT INTO N2   |
|           | SOUTH PROCEE                       | ED AND PASS EFAFA, MTHWALUME, HIBBERDENE, PROCE  | ED ALONO              | G R102 TURN RIGHT INTO AIKEN STREET AND TURN LEFT INTO<br>HEPSTONE STREET TURN RIGHT INTO RYDER STREET STRAIGHT   |
| 12.5      | INTO APPROVE                       | D TAXI RANK IN PORT SHEPSTONE AND OFF-LOAD.  |                       |   |
| 12.5      | FORWARD:                           | 02 - PORT SHEPSTONE TO LUSIKISIKI (NEW)  |                       | HT INTO NELSON MANDELA DRIVE, PROCEED TURN LEFT INTO  |
|           | QUALITY STREE                      | T, PROCEED TURN RIGHT INTO OSCAR NERO STREET AN  | ID TURN L             | HT INTO NELSON MANDELA DRIVE, PROCEED TORN LEFT INTO<br>EFT N2, PROCEED ALONG R61 NO PICK UP ON THE ROAD, PASS<br>, MAGWAMBU, PHAMATHOU, THANDATHO, SAINT ELIZABETH |
|           |                                    | CEED, TURN LEFT INTO APPROVED TAXI RANK LUSIKISIKI.  |                       | , WAGWAMBO, PRAMATROU, TRANDATRO, SAINT ELIZABETR   |
|           | FROM APPROVE                       |  |                       | ROAD, PROCEED ALONG R61 NO PICK UP AT FLAGSTAFF, BIZANA,<br>D, TONGASI, SOUTH BROOM TURN RIGHT INTO ALFODAVE TURN   |
|           | LEFT INTO R620                     | , PASS MARGATE, PASS SHELLY BEACH TURN LEFT INTO   | R103 IZO              | ISHA ROAD TURN RIGHT INTO R61 PROCEED AND TURN LEFT INTO<br>STREET, TURN RIGHT INTO NELSON MANDELA DRIVE, PROCEED   |
|           | AND TURN LEFT                      | I INTO RYDER STREET INTO APPROVED TAXI RANK PORT<br>ERE IS NO PICK UP IN MARGATE ON ROUTE FROM LUSIKIS | SHEPSTO               |   |
| 12.6      | KZPRERC28082                       | 51 - PORT SHEPSTONE TO BIZANA (NEW)  |                       |   |
|           |                                    |  |                       | TINTO NELSON MANDELA DRIVE, PROCEED TURN LEFT INTO  |
|           | TURN LEFT INTO                     | O N2, PROCEED AND TURN RIGHT INTO R61 NO PICK UP O   | F PASSEN              | T INTO QUALITY STREET AND RIGHT INTO OSCAR NERO STREET,<br>IGERS ON THE ROUTE, PROCEED ALONG R61 PASS SEA VIEW,   |
|           | RETURN:                            | EPELE, PROCEED ALONG R61 AND LEFT INTO APPROVED  |                       | K IN BIZANA AND OFF-LOAD.<br>UP PASSENGERS BEFORE REACHING PORT SHEPSTONE TAXI  |
|           | RANK LEFT INTO                     |  | AND TURN              | LEFT INTO QUALITY STREET, PROCEED TURN RIGHT INTO   |



-

|       | transport           Department:           Transport           Province of KwaZulu-Natal   |                     | GAZETTE<br>LGKZNG48-2023-MAR<br>REGION: ALL                                       |  |
|-------|---|---------------------|---|--|
| 1)    | Application Number: APP0151273  | 2)                  | Gazette Number: LGKZNG48-2023-MAR   |  |
| 3)    | Applicant: SR ZONDI<br>ID NO. 8302285661080<br>Association: IZINGOLWENI TAXI OWNERS ASSOCIATION   | 4)                  | Applicant Address:<br>P.O BOX 44<br>IZINGOLWENI<br>4260                           |  |
| 5)    | Existing Licence Holder: NOT APPLICABLE<br>ID NO. NOT APPLICABLE  | 6)                  | Existing Licence Holder Address:<br>NOT APPLICABLE                                |  |
| 7)    | Type of application: NEW OPERATING LICENCE  | 8)                  | Operating Licence Number: NOTAVAILABLE  |  |
| 9)    | Vehicle Type: MINIBUS   | 10)                 | 1 X 15 (SEATED) + 0 (STANDING)  |  |
| 11)   | Region: UGU-OGWINI  |                     |   |  |
| 12.1  | I 21008S21004R10050684 - IZINGOLWENI TO DURBAN<br>FROM APPROVED TAXI RANK IN IZINGOLWENI, TURN LEFT INTO N2-22, AND TURN LEFT INTO M4. PROCEED ALONG M4 TO DURBAN APPROVED TAXI<br>RANK. OFFLOAD, LOAD AND RETURN ALONG THE FORWARD ROUTE IN REVERSE. |                     |   |  |
| 12.2  | 12.2 21008S21008S00050687 - IZINGOLWENI TO EDEN STORE   |                     |   |  |
|       | FROM IZINGOLWENI TAXI RANK TAKE P284 TO EDEN STORE AF REVERSE.  | PROVED TAXI RANK    | . OFFLOAD, LOAD AND RETURN ALONG THE FORWARD ROUTE IN                             |  |
| 12.3  | 21008S21008S00050709 - IZINGOLWENI RURAL TO HARDING   | 3                   |   |  |
|       | FROM IZINGOLWENI TAXI RANK TURN LEFT TO N2-22.PROCEED<br>FORWARD ROUTE IN REVERSE.  | D ALONG N2-22 INTO  | HARDING TAXI RANK.OFFLOAD, LOAD AND RETURN ALONG THE                              |  |
| 12.4  | 21008S21008S00050719 - IZINGOLWENI TO MARGATE   |                     |   |  |
|       | FROM IZINGOLWENI TAXI RANK TAKE P284 AND TURN LEFT TO ROUTE.  | P732 AND STRAIGH    | T TO MARGATE TAXI RANK AND RETURN ALONG THE SAME                                  |  |
| 12.5  | 21008S21008S00050732 - FROM IZINGOLWENI TAXI RANK TAKE<br>RETURN ALONG THE FORWARD ROUTE IN REVERSE.  | P284, TURN LEFT TO  | ) P57 ROAD AND INTO BIZANA TAXI RANK. OFFLOAD, LOAD AND                           |  |
| 12.6  | 21008S21008S00050736 - IZINGOLWENI TO ORIBI FLATS   |                     |   |  |
|       | FROM IZINGOLWENI TAXI RANK TURN TO N2-22 ORIBI FLATS AN   | ND RETURN ALONG     | THE SAME ROUTE.   |  |
| 12.7  | 21008S21008S00050769 - IZINGOLWENI TO THONJENI / MAHLAE   | BATHINI.            |   |  |
|       | FROM IZINGOLWENI TAXI RANK, TURN LEFT TO N2-22, TURN RI   | IGHT TO D860 TO TH  | ONJENI / MAHLABATHINI AND RETURN ALONG THE SAME ROUTE.                            |  |
| 12.8  | 21008S21008S00050773 - IZINGOLWENI TO THUNGWA TAXI RAM  | NK.                 |   |  |
|       | FROM IZINGOLWENI TAXI RANK TURN LEFT TO N2-22, TURN RIG<br>FORWARD ROUTE IN REVERSE.  | GHT TO D1084 TO TH  | IUNGWA TAXI RANK. OFFLOAD, LOAD AND RETURN ALONG THE                              |  |
| 12.9  | 21008S2100HE10050765 - IZINGOLWENI TO PORT SHEPSTONE  | TAXI RANK.          |   |  |
|       | FROM IZINGOLWENI TAXI RANK TAKE P284, THEN TURN LEFT T<br>THE SAME ROUTE.   | TO N2-22 STRAIGHT   | THROUGH TO PORT SHEPSTONE TAXI RANK AND RETURN ALONG                              |  |
| 12.10 | 22064C2206LS10050681 - IZINGOLWENI TO CHIBINI   |                     |   |  |
|       | FROM APPROVED TAXI RANK IN IZINGOLWENI TURN RIGHT INT<br>RETURN ALONG THE FORWARD ROUTE IN REVERSE.   | TO P284,INTO N2,TUP | RN LEFT INTO P58, TO CHIBINI TAXI RANK. OFF LOAD, LOAD AND                        |  |
| 12.11 | 2209WC2209WC00050609 - IZINGOLWENI TO GCILIMA BAMBULA   | A                   |   |  |
|       | FROM APPROVED TAXI RANK IN IZINGOLWENI, INTO P284. PRO<br>P732 ROAD TO GCILIMA TAXI RANK, OFFLOAD, LOAD AND RETU  |                     | NTO APPROVED TAXI RANK BAMBULA TAXI RANK, TURN LEFT TO<br>RWARD ROUTE IN REVERSE. |  |

| 2        | Department:<br>Transport<br>Province of KwaZulu-N  | tal   | GAZETTE<br>LGKZNG48-2023-MAR<br>REGION: ALL   |
|----------|--|---|---|
| 1)       | Application Number: APP0151275   | 2)  | Gazette Number: LGKZNG48-2023-MAR   |
| 3)       | Applicant: HA MDINGI<br>ID NO. 6303115789085<br>Association: ZAMUKUKHANYA TAXI OWNER   | 4)<br>ASSOCIATION   | Applicant Address:<br>P.O BOX 50055<br>PORT SHEPSTNE<br>4240  |
| 5)       | Existing Licence Holder: NOT APPLICABLE<br>ID NO. NOT APPLICABLE   | 6)  | Existing Licence Holder Address:<br>NOT APPLICABLE  |
| 7)<br>9) | Type of application: NEW OPERATING LICEN<br>Vehicle Type: MINIBUS  | 8)<br>10)   | <b>Operating Licence Number:</b> NOTAVAILABLE<br>1 X 15 (SEATED) + 0 (STANDING)   |
| 11)      | Region: UGU-OGWINI   |   |   |
| 12.1     | KZPRERC2717062 - MURCHISON (REHOBOTH) TO   | ORT SHEPSTONE   |   |
|          | REHOBOTH AND RETURN BACK INTO MAIN HAR<br>ALONG THE WAY TURN RIGHT INTO RYDER STR<br>AND TURN PROCEED TO PASS MARBURG AND T<br>RYDER STREET ANOTHER RIGHT INTO DENNIS<br>CROSS R102 AND TURN LEFT INTO SINCLAIR RC | IG ROAD PROCEED TO MARBUR<br>T ANOTHER RIGHT INTO DENNIS<br>IN LEFT INTO NELSON MANDELA<br>PSTONE ROAD AND LEFT INTO<br>PICK AND DROP INTO ORIBI PL | RIGHT INTO DA12 ESPERANZER DRIVE PICK AND DROP TO<br>(S AND TURN LEFT INTO NELSON MANDELA DRIVE PICK AND DROP<br>S SHEPSTONE ROAD AND LEFT INTO CORNER STREET PROCEED<br>A DRIVE PICK AND DROP ALONG THE WAY TURN RIGHT INTO<br>CORNER STREET PROCEED AND TURN RIGHT INTO BAZLEY<br>AZA THEN PROCEED INTO AIKEN STREET TURN LEFT ON NELSON<br>'ONE TAXI RANK AND RETURN BACK USING THE SAME ROUTES AS |
| 12.2     | KZPRERC2717111 - MURCHISON (ORIBI FLATS) 1   | PORT SHEPSTONE  |   |
|          |  |   | LEFT INTO P262 ORIBI FLATS PICK AND DROP PROCEED TO IDWALA<br>RBURG TURN LEFT TO NELSON MANDELA DRIVE.  |
| 2.3      | KZPRERC2717160 - MURCHISON (MADAKANE) TO   | ORT SHEPSTONE   |   |
|          | WAY AND RETURN BACK INTO HARDING MAIN R<br>DRIVE PICK AND DROP ALONG THE WAY TURN F<br>STREET PROCEED AND TURN RIGHT INTO BAZL   | D TURN RIGHT PROCEED INTO I<br>HT INTO RYDER STREET ANOTH<br>CROSS R102 AND TURN LEFT IN<br>SON MANDELA DRIVE THEN RIG                              | T INTO D1098 INTO MADAKANE AREA PICK AND DROP ALONG THE<br>MARBURG PICK AND DROP. TURN LEFT INTO NELSON MANDELA<br>TER RIGHT INTO DENNIS SHEPSTONE ROAD LEFT INTO CORNER<br>NTO SINCLAIR ROAD PICK AND DROP INTO ORIBI PLAZA THEN<br>BHT IN RYDER STREET PROCEED INTO PORT SHEPSTONE TAXI   |
| 12.4     | KZPRERC2717209 - MURCHISON (JESUS) TO POL  | SHEPSTONE   |   |
|          | AND DROP INTO SASTI ROAD AND TURN LEFT IN<br>PICK AND DROP ALONG THE WAY TURN RIGHT I<br>STREET PROCEED AND TURN RIGHT INTO BAZL   | DAIRY ROAD CROSS P464 INTO<br>O RYDER STREET ANOTHER RIO<br>CROSS R102 AND TURN LEFT IN<br>SON MANDELA DRIVE THEN RIG                               | LEFT INTO KWANGWABE PROCEEDING INTO JESUS LOCATION PICK<br>D PROTEA ROAD THEN TURN LEFT INTO NELSON MANDELA DRIVE<br>SHT INTO DENNIS SHEPSTONE ROAD AND LEFT INTO CORNER<br>NTO SINCLAIR ROAD PICK AND DROP INTO ORIBI PLAZA THEN<br>SHT INTO RYDER STREET PROCEED INTO PORT SHEPSTONE TAXI   |
| 12.5     | KZPRERC2717258 - MURCHISON TO (MBOTSHA)  | PORT SHEPSTONE (ALTERNAT  | IVE)  |
|          | PASSING MGANKA AND TURN BACK INTO MAIN I<br>DROP ALONG THE WAY TURN RIGHT INTO RYDE<br>PROCEED AND TURN RIGHT INTO BAZLEY CROS   | RDING ROAD PROCEED INTO MA<br>STREET ANOTHER RIGHT INTO I<br>R102 AND TURN LEFT INTO SINC<br>IELA DRIVE THEN RIGHT INTO R                           | RIGHT INTO D1014 PICK AND DROP PROCEED INTO MBOTSHA<br>ARBURG TURN LEFT INTO NELSON MANDELA DRIVE AND PICK AND<br>DENNIS SHEPSTONE ROAD AND LEFT INTO CORNER STREET<br>JAIR ROAD PICK AND DROP INTO ORIBI PLAZA THEN PROCEED<br>YDER STREET PROCEED INTO PORT SHEPSTONE TAXI RANK AND   |
| 12.6     | KZPRERC2717307 - MURCHISON TO IZINGOLWEI   |   |   |
|          |  |   | LONG MAIN HARDING ROAD DROP ALONG THE WAY TURN LEFT<br>H NO PASSENGER USING THE SAME ROUTES AS DESCRIBED.   |
| 12.7     | KZPRERC2717356 - MURCHISON TO PORT SHEP  | ONE   |   |
|          | MASHEMBENI, GANYAZA, NDUNENI, NOBAMBA,<br>MANDELA DRIVE PICK AND DROP ALONG THE W<br>INTO CORNER STREET PROCEED AND TURN RIC   | II, ABC, NGWABE, NYENYEZI, ME<br>TURN RIGHT INTO RYDER STRE<br>FINTO BAZLEY CROSS R102 ANI<br>LEFT ON NELSON MANDELA DR                             | ROP MAVESHE, CROSS ROADS, NKONKA, KWASTHOLE, KING,<br>CRLEWOOD, MARBURG PROCEED ALONG TURN LEFT INTO NELSON<br>EET ANOTHER RIGHT INTO DENNIS SHEPSTONE ROAD AND LEFT<br>D TURN LEFT INTO SINCLAIR ROAD PICK AND DROP INTO ORIBI<br>IVE THEN RIGHT INTO RYDER STREET PORT SHEPSTONE TAXI   |
| 12.8     | KZPRERC2717405 - MURCHISON (ILLOVO MILLS)  | PORT SHEPSTONE  |   |
|          | PROCEED INTO ILLOVO MILLS AND TURN LEFT I<br>PROCEED INTO REYNOLDS STREET AND TURN<br>STREET ANOTHER RIGHT INTO DENNIS SHEPST<br>AND TURN LEFT INTO SINCLAIR ROAD PICK AND   | D PELICAN ROAD AND TURN RIC<br>HT INTO NELSON MANDELA DR<br>E ROAD AND LEFT INTO CORNE<br>ROP INTO ORIBI PLAZA THEN PR                              | ARBURG PICK AND DROP TURN LEFT INTO LEFT INTO P464<br>GHT INTO ALBERSVILLE ROAD AND LEFT INTO MEMORIAL ROAD<br>IVE PICK AND DROP ALONG THE WAY TURN RIGHT INTO RYDER<br>RS STREET PROCEED AND TURN RIGHT INTO BAZLEY CROSS R102<br>ROCEED INTO AIKEN STREET TURN LEFT INTO -NELSON MANDELA<br>RANK AND RETURN BACK USING THE SAME ROUTES AS   |
| 2.9      | KZPRERC2717454 - MURCHISON (MKHOLOMBE)   | PORT SHEPSTONE  |   |
|          | ROAD INTO PALM ROAD (MERLEWOOD) AND TU<br>TURN LEFT INTO NELSON MANDELA DRIVE PICK<br>SHEPSTONE ROAD AND LEFT INTO CORNER STI  | RIGHT (UNKNOWN ROAD) BACH   | LEFT INTO MKHOLOMBE RETURN BACK INTO CROSS MAIN HARDING<br>K INTO MAIN HARDING ROAD PROCEED TO PASS MARBURG AND<br>N RIGHT INTO RYDER STREET ANOTHER RIGHT INTO DENNIS<br>INTO BAZLEY CROSS R102 AND TURN LEFT INTO SINCLAIR ROAD   |

|             |  | transport  |   | C A ZETTE  |
|-------------|--|--|---|--|
| 2           |  | Department:  |   | GAZETTE  |
|             |  | Transport  |   | LGKZNG48-2023-MAR  |
|             | Statione Suit  | Province of KwaZulu-Natal  |   | REGION: ALL  |
| 1)          | Application Nun  | nber: APP0151276   | 2)  | Gazette Number: LGKZNG48-2023-MAR  |
| 3)          | Applicant: SN M<br>ID NO. 68070954<br>Association: UM  |  | 4)  | Applicant Address:<br>PO BOX 169<br>UMKOMAAS<br>4170   |
| 5)          | Existing Licence<br>ID NO. NOT APP   | e Holder: NOT APPLICABLE<br>PLICABLE   | 6)  | Existing Licence Holder Address:<br>NOT APPLICABLE   |
| 7)          |  | ion: NEW OPERATING LICENCE   | 8)  | Operating Licence Number: NOTAVAILABLE   |
| 9)          | Vehicle Type: M<br>Region: UGU-00  |  | 10)   | 1 X 15 (SEATED) + 0 (STANDING)   |
| 11)<br>12.1 | -  | 00053648 - UMZINTO TO DURBAN   |   |  |
|             | R6129 (PARK RY<br>INTO JEFFELS R<br>INTO PRINCE M<br>MANGOSUTHU H<br>S.J.SMITH HOST<br>COAST ROAD, T<br>PROCEED ALON<br>293 AND OFFLO.<br>(RETURN JOURN  | INIE IXOPO ROAD), TURN LEFT INTO R104, THEN INTO N2 FI<br>KOAD, DROP OFF POINT AT THE INTERSECTION OF PROSPE<br>CWAYIZENI DRICE, DROP OFF POINT EZIMBUZINI TAXI RANI<br>HIGHWAY, DROP OFF POINT AT THE UMLAZI TEHUIS HOTEL<br>EL ENTRANCE, PROCEED ALONG THE SOUTH COAST, DRO<br>HEN TURN LEFT INTO EDWIN SWALES VC DRIVE, PROCEEL<br>IG UMBILO ROAD THEN TURN RIGHT INTO GALE STREET, T<br>AD PASSENGERS.<br>NEY) | Reeway<br>Ection F<br>(, proc<br>. Entrai<br>P off P<br>) to umi<br>URN Lef         | URN LEFT INTO PARK RYNIE – UMZINTO ROAD, TURN LEFT INTO<br>NORTH BOUND, TURN LEFT INTO JOYNER ROAD, TURN RIGHT<br>ROAD, TURN RIGHT INTO OLD SOUTH COAST ROAD, TURN LEFT<br>EED ALONG PRINCE MCWAYIZENI DRIVE, TURN RIGHT INTO<br>VCE, PROCEED ALONG SOUTH COAST ROAD, DROP OFF POINT AT<br>OINT AT MEREBANK RAILWAY STATION, PROCEED ALONG SOUTH<br>SILO ROAD DROP OFF POINT AT KING EDWARD ENTRANCE,<br>T INTO WARWICK AVENUE, TURN RIGHT INTO THE RANK NO 2900-  |
|             | INTERSECTION<br>LEFT INTO THE<br>RIGHT INTO R61  | WITH SMITH STREET, TURN RIGHT INTO SOUTHERN FREEV<br>R100, TURN RIGHT INTO R120, DROP OFF POINT AT THE GJ  | VAY (M4)<br>CROOK<br>E, TURN  | ITO WEST STREET, TURN RIGHT INTO PARK STREET AT THE<br>, LEFT INTO THE N2 SOUTH BOUND, PROCEED STRAIGHT, TURN<br>ES HOSPITAL ENTRANCE, PROCEED ALONG THE R102, TURN<br>RIGHT INTO PARK RYNIE UMZINTO ROAD, TURN RIGHT INTO<br>THE PASSENGERS.  |
| 12.2        | 2209WC22067A1  | 0053656 - 9. UMZINTO TO PORT SHEPSTONE   |   |  |
|             | FROM UMZINTO TAXI RANK, TURN LEFT INTO OLD MAIN ROAD, TURN LEFT INTO ESPERANZA TO SEZELA ROAD, TURN RIGHT TO (N2) SOUTH<br>BOUNDARY, TURN LEFT INTO R102, DROP OFF ONLY AT HIBBERDENE ALONG R102, DROP OFF ONLY, AT THE INTERSECTION OF R102 PAIRVIEW<br>MISSION UMZUMBE ROAD, DROP OFF ONLY AT THE INTERSECTION OF R102 AND UMZUMBE STATION ROAD, DROP OFF MELVILLE ROAD<br>INTERSECTION AND R102, DROP OFF ONLY AT SOUTH PORT, TURN OFF ALONG R102, DROP OFF ONLY AT THE SEA PARK ALONG R102, TURN RIGH<br>INTERSECTION AND R102, DROP OFF ONLY AT SOUTH PORT, TURN OFF ALONG R102, DROP OFF ONLY AT THE SEA PARK ALONG R102, TURN RIGH<br>INTERSECTION STREET, TURN LEFT INTO NELSON MANDELA DRIVE, TURN RIGHT INTO RYDER ROAD, PROCEED INTO THE RANK, OFFLOAD AND PICK U |  |   |  |
|             | RETURN JOURN   | IEY.   |   |  |
|             | FROM PORT SHEPSTONE TAXI RANK, INTO RYDER ROAD, TURN LEFT INTO SHEPSTONE STREET, TURN RIGHT INTO REYNOLD STREET, TURN RIG<br>INTO COLLEY STREET, TURN LEFT INTO BAZLEY STREET, LEFT AGAIN INTO R102, TURN RIGHT AGAIN IN N2 FREEWAY NORTH BOUNDARY, TURN<br>LEFT INTO ESPERANZA SEZELA RAOD, DROP OF AT BURTON INTERSECTION OF ESPERANZA SEZELA AND R102, DROP OFF AT KWA NYUSWA AT<br>SHABALALA, DROP OFF AT GLIBHENI DROP OFF AT KWAJJIJ JUNCTION, TURN RIGHT INTO UMZINTO OLD MAIN ROAD, TURN RIGHT INTO UMZINTO<br>OLD MAIN ROAD, TURN RIGHT INTO UMZINTO TAXI RANK AND OFF LOAD PASSENGERS.   |  |   |  |
| 12.3        | 2209WC2206LS0<br>(FORWARD JOU  | 10053655 - UMZINTO TO PORT ST. JOHNS<br>RNEY)  |   |  |
|             | FREEWAY SOUT   | TH BOUND, UNTIL END OF FREEWAY, PROCEED ALONG R61  |   | LEFT INTO ESPERANZA SEZELA ROAD, TURN RIGHT INTO N2<br>T TO PORT ST. JOHNS MUNICIPALITY TAXI RANK.   |
|             | (RETURN JOURN  | ,  |   |  |
|             | SOUTH BROOM,<br>OFF LOAD AT BU<br>LOAD PASSENG<br>PULANGWENI, C<br>STANDARD BAN  | PROCEED ALONG THE N2 FREEWAY, TURN LEFT AT THE S<br>JRTON POINT AND OFF LOAD PASSENGERS AT NYUSWA TI<br>ERS AT NDLOVINI, OFF LOAD PASSENGERS AT MAHLUBI S<br>DFF LOAD PASSENGERS AT CHIBINI, OFF LOAD PASSENGER<br>K, OFF LOAD PASSENGERS AT KISMET STORE, TURN RIGH   | EZELA I<br>JRN OFF<br>TORE, O<br>RS AT ES   | AIGHT UNTIL THE BEGINNING OF N2 FREEWAY NORTH BOUND, AT<br>NTERCHANGE, TURN LEFT AGAIN INTO ESPERANZA SEZLA ROAD,<br>COFF LOAD AT SHABALALA POINT, OFF LOAD AT GILIBHENI, OFF<br>FF LOAD PASSENGERS, BENEVA OFF LOAD PASSENGERS AT<br>SPERANZA, OFF LOAD AT ENGEN GARAGE, OFF LOAD AT FNB AND<br>ZINTO TAXI RANK, OFF LOAD PASSENGERS.   |
| 12.4        |  | 10053657 - UMZINTO TO SCOTTBURGH & RETURN.   |   |  |
|             | UP AT UMZINTO<br>LEFT INTO R612<br>PROCEED PICK<br>ALONG R612, PII<br>LANE, PICK UP A<br>PICK UP AT RAIL<br>INTO MAIN STRE<br>INTO R102 DROF   | SECONDARY SCHOOL POINT, TURN LEFT INTO COURT RO<br>DROP OFF AND PICK UP AT UMZINTO PRISON, PROCEED P<br>UP AND DROP OFF AT KWA SMITH TURN OFF, PROCEED PI<br>CK UP AND DROP OFF AT PENNY ROAD (PARK HILL GARAG<br>NND DROP OFF AT HOME AFFAIRS TURN OFF, DROP OFF AI<br>WAY STATION, DROP OFF AND PICK UP AT CONVENT ROA<br>ET, BEACH ROAD, DROP OFF AND PICK AT THE PILLAY MA                                     | AD DRO<br>ALONG R<br>CK UP A<br>E) PROC<br>ND PICK<br>ND TURN<br>RKET, P<br>R102 DF | URN LEFT INTO UMZINTO PARK RYNIE ROAD, DROP OFF AND PICK<br>P OFF AND PICK UP AT OK FOOD MARKET PROCEED AND TURN<br>612 PICK UP AND DROP OFF AT KWAMELHLOENTOMBI POINT,<br>ND DROP OFF AT ELLINGHAM ESTATES TURN OFF, PROCEED<br>UP AT CAFÉ ERICA AND TOTAL GARAGE POINT, DROP OFF AT KARIMS<br>UP AT CAFÉ ERICA AND TOTAL GARAGE POINT, DROP OFF AND<br>OFF, PROCEED ALONG FIRST STREET PARK RYNIE TURN LEFT<br>ROCEED ALONG MAIN STREET AT THE INTERSECTION TURN RIGHT<br>ROP OFF AT SCOTTBURGH MALLTURN OFF, DROP OFF AND PICK<br>ITAXI RANK. |

| 3   |  |  | GAZETTE  |
|-----|--|--|--|
| 1   |  | Department:<br>Transport   | LGKZNG48-2023-MAR  |
|     | SALING SALIN   | Province of KwaZulu-Natal  | REGION: ALL  |
| .5  | 2209WC2206LS0  | 00053659 - UMZINTO TO IFAFA BEACH  |  |
|     | TO R102. DROP<br>PROCEED ALO<br>ROAD (BAZLEY   | OFF OR PICK UP BURTON INTERSECTION, DROP OFF / PIC<br>NG R102 DROP OFF OR PICK UP KWA MAHLOKOHLOKO CO  | ROM INTERSECTION TURN LEFT ESPERANZA SEZELA ROAD TURN RIGHT<br>K UP / DROP OFF ON PICK UP KWA MAGWAZA JIJI INTERSECTION AND RI<br>WPOUND, PICK UP OR DROP OFF AT INTERSECTION OF R102 AND P660<br>LAGOON DRIVE. TURN RIGHT INTO LAGOON DRIVE DROP OFF OR PICK U<br>P OFF BAZLEY BEACH CARAVAN CAMPING RESORT.  |
|     | P560 DROP OFF<br>FARM ENTRANC<br>UP KWA BURTO<br>NDLOVINI, DRO<br>OFF AND PICK L<br>DROP OFF AT U<br>MAIN ROAD PIC<br>PICK UP AT KISI<br>CHECKOUT PRO  | OR PICK UP AT THE INTERSECTION OF P560 AND R102 (KI<br>E: RETURN ALONG R102 DROP OFF AND PICK UP AT KWA<br>NINTERSECTION TURN LEFT TO ESPERANZA SEZELA ROA<br>P OFF PICK UP KWA JIJI JUNCTION, DROP OFF AND PICK UJ<br>JP ECHIBINI, DROP OFF AND PICK UP AT ESPERANZA DRIF<br>MZINTO MOTOR GARAGE AND PICK UP TURN RIGHT TO UM<br>K UP AND DROP OFF UMZINTO TOWN BOARD PROCEED AL  | DTTAGES, DROP OFF OR PICK UP P560 LAGOON DRIVE TURN LEFT INTO<br>NGSDALE) TURN LEFT INTO R102 DROP OFF OR PICK UP AT THE BANANA<br>MAHLOKOHLOKO COMPOUND PROCEED ALONG R102, DROP OFF OR PICK<br>D DROP OFF AND PICK UP KWA NYUSWA, DROP OFF AND PICK UP AT<br>> KWAHLANTI, DROP OFF AND PICK UP AT BENEVA INTERSECTION, DROP<br>I STORE TURN OFF DROP OFF AND PICK UP UMZINTO RAILWAY STATION,<br>IZINTO OLD MAIN ROAD AT FNB DROP OFF AND PICK UP PROCEED ALONG<br>ONG MAIN ROAD, DROP OFF AT QUICK FITT OR PICK UP DROP OFF OR<br>ROP OFF, OR PICK UP AT CURRY BAR, DROP OFF OR PICK UP AT<br>K.  |
| 2.6 | 2209WC2209WC   | 200053649 - UMZINTO TO GHANDINAGER   |  |
|     | AND PICK UP AT<br>INTO OLD MAIN<br>HAZELWOOD S'<br>PICK UP AT THE<br>RIGHT INTO FAI<br>NIGHTINGALE A<br>INTERSECTION<br>DROP OFF AND   | I THE PARKING AREA ALONG THE UNNAMED ROAD AT RIVI<br>ROAD P197/1, DROP OFF AND PICK UP AT TEMPLE ROAD T<br>TORE PROCEED ALONG OLD MAIN ROAD, TURN RIGHT INTO<br>INTERSECTION OF NIGHTINGALE ROAD, DROP OFF AND P<br>CON ROAD DROP OFF AND PICK UP AT INTERSECTION OF<br>ND FALCON ROAD, TURN LEFT INTO NIGHTINGALE ROAD,<br>OF FLAMINGO AND P197/1 (UMZINTO OLD MAIN ROAD), TUI  | P197/1), TURN LEFT INTO UNNAMED ROAD TO RIVERSIDE PARK. DROP OF<br>RSIDE PARK. TURN RIGHT BACK INTO UNNAMED ROAD AND TURN LEFT<br>URN OFF ALONG THE SAME OLD MAIN ROAD, DROP OFF AND PICK UP AT<br>D FLAMINGO ROAD LEADING TO GHANDINAGER TOWNSHIP, DROP OFF AN<br>ICK UP AT INTERSECTION OF NIGHTINGALE AND PELICAN ROAD, TURN<br>FALCON ROAD, DROP OFF AND PICK UP AT THE INTERSECTION OF<br>FURN RIGHT INTO FLAMINGO ROAD, DROP OFF AND PICK AT THE<br>RN LEFT INTO P197/1 DROP OFF AND PICK UP AT HAZELWOOD STORE,<br>97/1 DROP OFF AND PICK UP AT TURN OFF TO RIVERSIDE PARK PROCEEL<br>IROP PASSENGERS.  |
| 2.7 | 2209WC2209WC<br>(FORWARD JOU   | 200053651 - 4. UMZINTO TO MALANGENI AREA<br>IRNEY)   |  |
|     | FIRST NATIONA<br>THE SAME ROA<br>PICK UP PASSE<br>PROCEED ALON<br>INTERSECTION,<br>INTERSECTION,<br>PICK UP PASSE<br>DROP OFF AT N<br>OFF AND PICK U<br>ALONG D13 RO,<br>ROAD, DROP OI<br>MHANGAMKHUI<br>UNNAMED ROA<br>ROAD, DROP OI<br>MHANGAMKHUI<br>UNNAMED ROA<br>ROAD, DROP OI<br>SPERAN,<br>ROAD INTERSE<br>THE SAME ROA<br>PICK UP AT UM,<br>BANK, DROP OF<br>PROCEED ALON | L BANKS, TURN LEFT INTO ESPERANZA SEZELA ROAD, DR.<br>D, DROP AND PICK UP PASSENGERS AT ESPERANZA OLD I<br>NGERS AT DRIFT STORE, PROCEED ALONG THE SAME RO/<br>IG THE SAME ROAD, DROP AND PICK UP PASSENGERS AT<br>DROP AND PICK UP PASSENGERS AT MAHLUBI STORE (F<br>DROP AND PICK UP AT NKOMBO INTERSECTION.<br>THE D13 ROAD INTERSECTION, TURN LEFT INTO D13 R<br>D, DROP OFF AND PICK UP AT KWATHUSI, DROP OFF AND<br>I SCHOOL, PROCEED ALONG THE UNTAINTO BIN<br>F AND PICK UP AT KWAMASITHELA, TURN LEFT INTO BIN<br>F MAMTHIYANE. PROCEED ALONG THE UNNAMED ROAD<br>ZA SEZELA ROAD, DROP OFF AND PICK UP AT EZIMANGWE<br>CTION (PLANGWENI), DROP OFF AND PICK UP AT EZIMANGWE<br>D, DROP OFF AND PICK UP AT ESPERANZA LD SUGAR MILL<br>ZINTO STATION, TURN RIGHT INTO UMZINTO OLD MAIN RO<br>F AND PICK UP ANT RIGHT INTO UMZINTO TO AT<br>F AND PICK UP AT SUBMET TRADING STORE, DROP OFF AND<br>FICA MPERCE UP AT NOR THE NOR ONE AND AN ROM ONE ONE AND AND AND AND NOR<br>D, DROP OFF AND PICK UP AT ESPERANZA LD SUGAR MILL<br>ZINTO STATION, TURN RIGHT INTO UMZINTO OLD MAIN ROM<br>F AND PICK UP AT KIMBET TRADING STORE, DROP OFF AND<br>F AND PICK UP AT KIMBET TRADING STORE, DROP OFF AND<br>F AND PICK UP AT KIMBET TRADING STORE, DROP OFF AND<br>F AND PICK UP AT KIMBET TRADING STORE, DROP OFF AND<br>F AND PICK UP AT KIMBET TRADING STORE, DROP OFF AND<br>F AND PICK UP AT ESPERANZA LD SUGAR MILL | ND, DROP AND PICK UP PASSENGERS AT D13 INTERSECTION (PLANGWEN<br>ZIMANGWENI, DROP OFF AND PICK UP PASSENGERS AT BENEVA<br>WAHLANTI), DROP OFF AND PICK UP PASSENGERS AT BENEVA<br>WAHLANTI), DROP OFF AND PICK UP PASSENGERS AT KWAJIJI<br>F AND PICK UP PASSENGERS AT GLIBENI INTERSECTION, DROP OFF AND<br>E ROAD, DROP AND PICK UP AT N2 ON RAMP, PROCEED INTO R102 ROAD,<br>ND PICK UP PASSENGERS AT OLD SEZELA ROAD INTERSECTION, DROP<br>DROP OFF AND PICK UP AT N2 ON RAMP, PROCEED ALONG THE SAME<br>EN TURN RIGHT INTO AN UNNAMED ROAD, PROCEED ALONG THE SAME<br>DAD. PROCEED ALONG THE SAME ROAD, PROCEED ALONG THE SAME<br>SECTION WITH ESPERANZA SEZELA ROAD, CROSS OVER TO THE<br>PICK UP AT MNGQUBUZENI CIRCLE, PROCEED ALONG THE UNNAMED<br>EVA COMPOUND, DROP OFF AND PICK UP AT MAGUNDENYANA, DROP OFF<br>UNTIL BENEVA ESPARANZA SEZELA ROAD INTERSECTION, TURN LEFT<br>NI. DROP OFF AND PICK UP AT PLANGWENI AND ESPERANZA SEZELA<br>DROP OFF AND PICK UP AT PLANGWENI AND ESPERANZA SEZELA<br>DROP OFF AND PICK UP AT SOMKHANDI HOSPITAL. DROP OFF AND<br>DROP OFF AND PICK UP AT STANDARD BANK AND FIRST NATIONAL<br>ID PICK UP AT CURRY BAR, DROP OFF DICK UP AT CHECKUDT. |
| 2.8 | DEPART FROM<br>D13 ROAD, PRO<br>ENTRANCE, PRI<br>KELSO CLINIC S<br>SAME ROAD AT<br>RIGHT INTO R1(<br>HOLIDAY RESO<br>RYNIE STATION   | CEED, TURN LEFT INTO R102, DROP OFF AND PICK UP AT :<br>DCEED AT TEA GARDEN, DROP OFF AND PICK UP AT AIRES<br>HELTER, PROCEED AND TURN RIGHT INTO KELSO STATIO<br>HAPPY WANDERERS CARAVAN PARK CIRCLE, DROP OFF /<br>20, DROP OFF AND PICK UP AT ABRAMS FARM, TURN OFF ,<br>RT, PROCEED, DROP OFF AND PICK UP AT HALFWAY SERV<br>, DROP OFF AND PICK UP PASSENGERS   | D, TURN LEFT INTO ESPERANZA SEZELA ROAD PROCEED, TURN LEFT INT<br>SELBOURNE HOTEL GOLF CLUB, DROP AND PICK UP AT UMDONI PARK<br>NURSERY TURN OFF, PROCEED ALONG R102, DROP OFF AND PICK UP A<br>N ROAD, DROP OFF AND PICK UP AT THE STATION, PROCEED ALONG THE<br>ND PICK UP PASSENGERS, TURN BACK ALONG STATION ROAD, TURN<br>PROCEED ALONG R102, DROP OFF AND PICK UP AT ELINGHAM ESTATE<br>ICE STATION, PROCEED RIGHT INTO R612, PROCEED STRAIGHT TO PARK   |
|     | INTO R102, DRC<br>STATION ROAD<br>PASSENGERS A<br>NKOMBO POINT   | PARK RYNIE STATION, TURN LEFT INTO R612, DROP OFF A<br>P OFF AND PICK UP PASSENGERS AT ABRAMS FARMS, PR<br>T TURN OFF PROCEED ALONG R102, DROP OFF AND PICK U<br>IT PENNINGTON TEA GARDENS, TURN OFF , PROCEED, TUI  | ND PICK UP PASSENGERS, AT PARK RYNIE SERVICE STATION, TURN LEF<br>OCEED ALONG R102, DROP OFF AND PICK UP PASSENGERS AT KELSO<br>P PASSENGERS AT THE CLINIC SHELTER, DROP OFF AND PICK UP<br>RN RIGHT INTO D13 ROAD, DROP OFF AND PICK UP PASSENGERS AT<br>GHT INTO SEZELA ESPERANZA ROAD, TURN RIGHT AGAIN INTO OLD MAI  |
| .9  | 2209WC2209WC<br>(FORWARD JOU   | 00053653 - UMZINTO TO SHAYAMOYA<br>IRNEY)  |  |
|     | DEPART FROM<br>ALONG UMZINT  | THE UMZINTO TAXI RANK, TURN LEFT AT THE UMZINTO MA<br>O ROAD, OFF LOAD AT THE TOWNSHIP AND RETURN.   | IN ROAD, TURN LEFT INTO TOWN BOARD, PROCEED TO SHAYAMOYA   |
|     | (RETURN JOUR   |  |  |
|     |  |  | LEFT TO TOWN BOARD, OFF LOAD PASSENGERS, TURN RIGHT AND OFF<br>COCEED TO UMZINTO AND OFF LOAD AT UMZINTO TAXI RANK AND OFF   |

|       |  | <b>transport</b> Department: Transport Province of KwaZulu-Natal   | GAZETTE<br>LGKZNG48-2023-MAR<br>REGION: ALL   |
|-------|--|--|---|
| 12.10 | 2209WC2209WC   | 00053654 - UMZINTO TO LUSIKISIKI.  |   |
|       | FORWARD JOUF   | RNEY.  |   |
|       |  | JMZINTO TAXI RANK AND TURN LEFT AT UMZINTO OLD MAIN ROAD<br>DUTH BOUND UNTIL THE END OF THE FREEWAY AND PROCEED AL   |   |
|       | RETURN JOURN   | EY.  |   |
|       | AT SOUTH BROO<br>OFF LOAD PASS   | DM, PROCEED ALONG THE N2 FREEWAY, TURN LEFT AT SEZELA IN<br>ENGERS AT EPULANGWENI, OFF LOAD PASSENGERS AT CHIBINI /<br>E, OFF LOAD KISMET STORE AND OFF LOAD AT CHECKOUT STORE   | STRAIGHT UNTIL THE BEGINNING OF N2 FREEWAY NORTH BOUND<br>ITER CHANGE, TURN LEFT AGAIN INTO ESPERANZA SEZELA ROAD,<br>NND OFF LOAD PASSENGERS AT ESPERANZA, OFF LOAD AT<br>E UMZINTO, PASS ROBOTS, TURN RIGHT, OFF LOAD PASSENGERS  |
| 12.11 | 2209WC2209WC   | 00053658 - UMZINTO TO DUMISA.  |   |
|       | FORWARD JOUF   | RNEY.  |   |
|       | PARKING AREA,<br>TEMPLE ROAD,<br>PROCEED ALON<br>PROCEED ALON<br>DROP OFF AND<br>ON THE SAME R                 | PROCEED TO THE UMZINTO OLD MAIN ROAD AND TURN LEFT, AL<br>DROP OFF AND PICK UP PASSENGERS AT HAZELWOOD STORE, PI<br>IG THE D153 ROAD, THEN DROP OFF AND PICK UP AT KARIMS, PRO<br>IG THE D153 ROAD THEN DROP OFF AND PICK UP PASSENGERS AT<br>PICK UP PASSENGERS AT KWA MAKHANYA, PROCEED ALONG THE  | ROCEED ALONG THE OLD MAIN ROAD, TURN LEFT INTO D153 ROAD,<br>DCEED ALONG D153 ROAD, DROP OFF AND PICK UP AT OQALWENI,<br>T GODENI, DROP OFF AND PICK UP PASSENGERS AT MALUNGISA,<br>E SAME D153, DROP OFF AND PICK UP AT KWA NGCOBO, PROCEED<br>F AND PICK UP PASSENGERS AT KWAMVUBU ESIQIWINI, PROCEED                         |
|       | FORWARD JOUF   | RNEY.  |   |
|       | PROCEED ALON<br>PASSENGERS A<br>ALONG THE SAM<br>KWAMALUNGISA<br>ROAD (D153), TU<br>SAME ROAD, PIO             | ROP OFF PASSENGERS AT KWADUMISA ERINGINI, PROCEED ALON<br>IG THE SAME ROAD, PICK UP AND DROP OFF PASSENGERS AT KW<br>T KWANGCOBO STORE, PROCEED ALONG THE SAME ROAD, PICK<br>IE ROAD, PICK UP AND DROP OFF PASSENGERS AT KWAMAKHAN'<br>A, PROCEED PICK UP AND DROP OFF AT OQALWENI, PROCEED AN<br>JRN RIGHT INTO UMZINTO OLD MAIN ROAD, PICK UP AND DROP OF<br>XC UP AND DROP OFF PASSENGERS AT TEMPLE ROAD, PROCEED<br>DROP OFF AND PICK UP PASSENGERS AND RETURN INTO UMZIN' | ANTOBELA STORE PROCEED, PICK UP AND DROP OFF<br>UP AND DROP OFF PASSENGERS AT EDIPHWINI RANK, PROCEED<br>YA, PROCEED PICK UP AND DROP OFF PASSENGERS AT<br>D PICK PASSENGERS AT KARIMS, PROCEED ALONG THE SAME<br>F PASSENGERS AT HAZELWOOD STORE, PROCEED ALONG THE<br>ALONG THE OLD MAIN ROAD, TURN RIGHT INTO RIVERSIDE PARK |
| 12.12 | 2209WC31001F1  | 0053650 - UMZINTO TO BHIZANA AND RETURN:   |   |
|       | FREEWAY SOUT<br>RETURN:<br>DEPART FROM E<br>BOUND AT SOUT<br>SEZELA ROAD, (<br>AND OFF LOAD A<br>LOAD AT ENGIN | JMZINTO TAXI RANK, TURN LEFT AT UMZINTO OLD MAIN ROAD, TU<br>'HBOUND UNTIL THE END OF THE FREEWAY PROCEED ALONG R6'<br>3HIZANA TAXI RANK AND TURN RIGHT INTO R61 FREEWAY PROCE<br>ITHBROOM PROCEED ALONG THE N2 FREEWAY, TURN LEFT AT TH<br>5FF LOAD AT BURTION AND OFF LOAD AT NYUSWA, OFF LOAD AT TH<br>AT MAHLUBI STORE, OFF LOAD AT BHINIVA, OFF LOAD AT EPULAN<br>E MOTOR GARAGE, OFF LOAD AT FNB BANK, OFF LOAD AT KISME<br>UMZINTO TAXI RANK AND RETURN.                | I DIRECT TO BHIZANA TAXI RANK.<br>ED STRAIGHT UNTIL BEGINNING OF THE N2 FREEWAY NORTH<br>E SEZELA INTERSECTION, TURN LEFT AGAIN INTO ESPERANZA<br>(WA SHABALALA, OFF LOAD AT GILBHEN, OFF LOAD AT NDLOVIN<br>GWEN, OFF LOAD AT CHIBINI, OFF LOAD AT ESPERANZA, OFF  |

|           |   | <b>transport</b> Department: Transport Province of KwaZulu-Natal  |  | GAZETTE<br>LGKZNG48-2023-MAR<br>REGION: ALL  |
|-----------|---|---|--|--|
| 1)        | Application Nun   | nber: APP0151277  | 2)   | Gazette Number: LGKZNG48-2023-MAR  |
| 3)        | Applicant: HA M<br>ID NO. 63031157<br>Association: ZA   |   | 4)   | Applicant Address:<br>P.O BOX 50055<br>PORT SHEPSTNE<br>4240   |
| 5)        | Existing Licence<br>ID NO. NOT APP  | Bilder: NOT APPLICABLE  | 6)   | Existing Licence Holder Address:<br>NOT APPLICABLE   |
| 7)        |   | ION: NEW OPERATING LICENCE  | 8)   | <b>Operating Licence Number:</b> NOTAVAILABLE  |
| 9)<br>11) | Vehicle Type: M<br>Region: UGU-00   |   | 10)  | 1 X 15 (SEATED) + 0 (STANDING)   |
| 12.1      |   | 62 - MURCHISON (REHOBOTH) TO PORT SHEPSTONE   |  |  |
|           | REHOBOTH AND<br>ALONG THE WA'<br>AND TURN PROO<br>RYDER STREET<br>CROSS R102 AN                 | RETURN BACK INTO MAIN HARDING ROAD PROCEE<br>Y TURN RIGHT INTO RYDER STREET ANOTHER RIGH<br>CEED TO PASS MARBURG AND TURN LEFT INTO NEL<br>ANOTHER RIGHT INTO DENNIS SHEPSTONE ROAD A<br>D TURN LEFT INTO SINCLAIR ROAD PICK AND DROP   | D TO MARBUR<br>T INTO DENNIS<br>SON MANDELA<br>ND LEFT INTO<br>INTO ORIBI PL | RIGHT INTO D412 ESPERANZER DRIVE PICK AND DROP TO<br>G AND TURN LEFT INTO NELSON MANDELA DRIVE PICK AND DROP<br>S HEPSTONE ROAD AND LEFT INTO CORNER STREET PROCEED<br>A DRIVE PICK AND DROP ALONG THE WAY TURN RIGHT INTO<br>CORNER STREET PROCEED AND TURN RIGHT INTO BAZLEY<br>AZA THEN PROCEED INTO AIKEN STREET TURN LEFT ON NELSON<br>ONE TAXI RANK AND RETURN BACK USING THE SAME ROUTES AS |
| 12.2      | KZPRERC27171  | 11 - MURCHISON (ORIBI FLATS) TO PORT SHEPSTON   | E  |  |
|           |   | ON TAXI RANK TURN LEFT INTO MAIN HARDING ROA<br>JRN AND TURN LEFT INTO MAIN HARDING ROAD PRO  |  | EFT INTO P262 ORIBI FLATS PICK AND DROP PROCEED TO IDWALA  |
| 12.3      |   | 60 - MURCHISON (MADAKANE) TO PORT SHEPSTONE   |  |  |
|           | WAY AND RETU<br>DRIVE PICK AND<br>STREET PROCE<br>PROCEED INTO                                  | RN BACK INTO HARDING MAIN ROAD TURN RIGHT PF<br>DROP ALONG THE WAY TURN RIGHT INTO RYDER S<br>ED AND TURN RIGHT INTO BAZLEY CROSS R102 AND  | ROCEED INTO I<br>STREET ANOTH<br>TURN LEFT IN<br>RIVE THEN RIG               | INTO D1098 INTO MADAKANE AREA PICK AND DROP ALONG THE<br>WARBURG PICK AND DROP. TURN LEFT INTO NELSON MANDELA<br>HER RIGHT INTO DENNIS SHEPSTONE ROAD LEFT INTO CORNER<br>ITO SINCLAIR ROAD PICK AND DROP INTO ORIBI PLAZA THEN<br>HT IN RYDER STREET PROCEED INTO PORT SHEPSTONE TAXI   |
| 12.4      | FROM MURCHIS<br>AND DROP INTC<br>PICK AND DROP<br>STREET PROCE<br>PROCEED INTO<br>RANK AND RETU | SASTI ROAD AND TURN LEFT INTO DAIRY ROAD CR<br>ALONG THE WAY TURN RIGHT INTO RYDER STREET<br>ED AND TURN RIGHT INTO BAZLEY CROSS R102 AND<br>AIKEN STREET TURN LEFT ON NELSON MANDELA DI<br>JRN BACK USING THE SAME ROUTES AS DESCRIBED | OSS P464 INTC<br>ANOTHER RIC<br>TURN LEFT IN<br>RIVE THEN RIG<br>D.          | EFT INTO KWANGWABE PROCEEDING INTO JESUS LOCATION PICK<br>PROTEA ROAD THEN TURN LEFT INTO NELSON MANDELA DRIVE<br>SHT INTO DENNIS SHEPSTONE ROAD AND LEFT INTO CORNER<br>ITO SINCLAIR ROAD PICK AND DROP INTO ORIBI PLAZA THEN<br>HT INTO RYDER STREET PROCEED INTO PORT SHEPSTONE TAXI  |
| 12.5      | FROM MURCHIS<br>PASSING MGAN<br>DROP ALONG TH<br>PROCEED AND<br>INTO AIKEN STR                  | KA AND TURN BACK INTO MAIN HARDING ROAD PRO<br>HE WAY TURN RIGHT INTO RYDER STREET ANOTHEF<br>TURN RIGHT INTO BAZLEY CROSS R102 AND TURN L  | D AND TURN F<br>CEED INTO MA<br>R RIGHT INTO E<br>EFT INTO SINC              | VE)<br>RIGHT INTO D1014 PICK AND DROP PROCEED INTO MBOTSHA<br>RBURG TURN LEFT INTO NELSON MANDELA DRIVE AND PICK AND<br>DENNIS SHEPSTONE ROAD AND LEFT INTO CORNER STREET<br>LAIR ROAD PICK AND DROP INTO ORIBI PLAZA THEN PROCEED<br>YDER STREET PROCEED INTO PORT SHEPSTONE TAXI RANK AND  |
| 12.6      | MURCHISON TA  | )7 - MURCHISON TO IZINGOLWENI<br>XI RANK TURN RIGHT INTO MAIN HARDING ROAD AN<br>ENI AND RIGHT P284 IZINGOLWENI TAXI RANK. RETU   | D PROCEED AI   | LONG MAIN HARDING ROAD DROP ALONG THE WAY TURN LEFT<br>I NO PASSENGER USING THE SAME ROUTES AS DESCRIBED.  |
| 12.7      | KZPRERC271738<br>FROM MURCHIS<br>MASHEMBENI, G  | 56 - MURCHISON TO PORT SHEPSTONE<br>ON TAXI RANK TURN LEFT INTO MAIN HARDING ROA<br>JANYAZA, NDUNENI, NOBAMBA, JOJI, ABC, NGWABE,   | D PICK AND DI<br>NYENYEZI, ME  | ROP MAVESHE, CROSS ROADS, NKONKA, KWASTHOLE, KING,<br>RLEWOOD, MARBURG PROCEED ALONG TURN LEFT INTO NELSON<br>ET ANOTHER RIGHT INTO DENNIS SHEPSTONE ROAD AND LEFT   |
|           | INTO CORNER S<br>PLAZA THEN PR  | TREET PROCEED AND TURN RIGHT INTO BAZLEY CF<br>OCEED INTO AIKEN STREET TURN LEFT ON NELSON<br>JRN BACK USING THE SAME ROUTES AS DESCRIBED   | ROSS R102 ANI<br>MANDELA DR  | D TURN LEFT INTO SINCLAIR ROAD PICK AND ROP INTO CHI<br>I VE THEN RIGHT INTO RYDER STREET PORT SHEPSTONE TAXI  |
| 12.8      | KZPRERC271740   | 05 - MURCHISON (ILLOVO MILLS) TO PORT SHEPSTO   | NE   |  |
|           | PROCEED INTO<br>PROCEED INTO<br>STREET ANOTH<br>AND TURN LEFT                                   | ILLOVO MILLS AND TURN LEFT INTO PELICAN ROAD<br>REYNOLDS STREET AND TURN RIGHT INTO NELSON<br>ER RIGHT INTO DENNIS SHEPSTONE ROAD AND LEF<br>INTO SINCLAIR ROAD PICK AND DROP INTO ORIBI P  | AND TURN RIG<br>MANDELA DR<br>T INTO CORNE<br>LAZA THEN PR                   | ARBURG PICK AND DROP TURN LEFT INTO LEFT INTO P464<br>HT INTO ALBERSVILLE ROAD AND LEFT INTO MEMORIAL ROAD<br>IVE PICK AND DROP ALONG THE WAY TURN RIGHT INTO RYDER<br>R STREET PROCEED AND TURN RIGHT INTO BAZLEY CROSS R102<br>OCEED INTO AIKEN STREET TURN LEFT INTO -NELSON MANDELA<br>RANK AND RETURN BACK USING THE SAME ROUTES AS   |
| 12.9      | KZPRERC27174  | 54 - MURCHISON (MKHOLOMBE) TO PORT SHEPSTON   | IE   |  |
|           | ROAD INTO PAL<br>TURN LEFT INTO<br>SHEPSTONE RO<br>PICK AND DROP                                | M ROAD (MERLEWOOD) AND TURN RIGHT (UNKNOW)<br>) NELSON MANDELA DRIVE PICK AND DROP ALONG <sup>-</sup><br>AD AND LEFT INTO CORNER STREET PROCEED AND   | IN ROAD) BACH<br>THE WAY TURN<br>TURN RIGHT I<br>EET TURN LEF                | EFT INTO MKHOLOMBE RETURN BACK INTO CROSS MAIN HARDING<br>K INTO MAIN HARDING ROAD PROCEED TO PASS MARBURG AND<br>N RIGHT INTO RYDER STREET ANOTHER RIGHT INTO DENNIS<br>NTO BAZLEY CROSS R102 AND TURN LEFT INTO SINCLAIR ROAD<br>T ON NELSON MANDELA DRIVE THEN RIGHT INTO RYDER STREET<br>IE ROUTES AS DESCRIBED.   |

|      |  | <b>transport</b> Department: Transport Province of KwaZulu-Natal  |  | <b>GAZETTE</b><br>LGKZNG48-2023-MAR<br>REGION: ALL   |
|------|--|---|--|--|
| 1)   | Application Nur  | nber: APP0151278  | 2)   | Gazette Number: LGKZNG48-2023-MAR  |
| 3)   | Applicant: S MC<br>ID NO. 90032005<br>Association: IN/   |   | 4)   | Applicant Address:<br>M306 BHUNGEZI ROAD<br>KWAMASHU<br>4359   |
| 5)   | Existing Licence<br>ID NO. NOT APP   | Holder: NOT APPLICABLE     LICABLE  | 6)   | Existing Licence Holder Address:<br>NOT APPLICABLE   |
| 7)   | Type of applicat   | ion: NEW OPERATING LICENCE  | 8)   | Operating Licence Number: LGKZN1403001322  |
| 9)   | Vehicle Type: M  | INIBUS  | 10)  | 1 X 15 (SEATED) + 0 (STANDING)   |
| 11)  | Region: GREAT  | ERNORTH   |  |  |
|      | TURNING RIGHT<br>TURN LEFT INTO<br>AND PROCEED<br>PROCEED TO C<br>ALTERNATIVEL'<br>UMGENI ROAD,-<br>STREET, LEFT II<br>SOLDIER'S WAY<br>WARWICK AVEN<br>RUSSEL STREE | RTING POINT AT EMSTHEBHENI TAXI RANK O<br>INTO UN-NAMED ROAD AND PROCEED TO C<br>O MR93, ALONG MR93, INTO KWAMASHU HIG<br>TO SOLDIER'S WAY TAXI RANK), OR (RIGHT IN<br>TAXI RANK) SOLDIER'S WAY, RIGHT INTO BRIC<br>VTO ORDNANCE ROAD, LEFT INTO SOLDIER'S<br>TAXI RANK).SOLDIER'S WAY, RIGHT INTO U<br>IUE, INTO CENTENARY ROAD AND PROCEED<br>T, LEFT INTO LEOPOLD SREET, RIGHT INTO V<br>TO LEOPOLD STREET, RIGHT INTO WARWICD | ONGO AND RETURN A<br>HWAY (M25), INTO NOF<br>HTO LEOPOLD STREET<br>KHILL ROAD, INTO PO<br>S WAY, RIGHT INTO QL<br>JEEN STREET, INTO RI<br>TO CENTENARY ROAE<br>VARWICK AVENUE, INT | IR93 AROUND THE CIRCLE, TURNING RIGHT INTO M27, ALONG M27,<br>LONG THE SAME ROUTE TURNING LEFT INTO M27, ALONG M27,<br>ITH COAST ROAD (R12), INTO UMGENI ROAD, (INTO SOLDIER'S WAY<br>, RIGHT INTO WARWICK AVENUE, INTO CENTENARY ROAD, AND<br>INT ROAD, RIGHT INTO BAY TERRACE, RIGHT INTO STANGER<br>IEEN STREET, RIGHT INTO FIELD STREET AND PROCEED TO<br>JSSEL STREET, LEFT INTO LEOPOLD STREET, RIGHT INTO<br>O CENTENARY ROAD AND PROCEED TO CENTENARY ROAD TAXI<br>O ALICE STREET, RIGHT INTO SOLDIER'S WAY AND PROCEED TO |
| 12.2 | NAMIBIA TO DU<br>FROM THE STAF<br>POLICE STATIO<br>ROAD TO NAMIE<br>NEWLANDS EXF<br>M21 OFF-RAMP,<br>ALONG UMGEN   | RTING POINT AT EMTSHEBHENI TAXI RANK O<br>N, ALONG NEWLANDS EXPRESS WAY, TURNII<br>IA, CONTINUE ALONG AN UN-NAMED ROAD,<br>RESS WAY, INTO MR93, ALONG MR93, INTO I<br>CONTINUE ALONG THE OFF-RAMP TO THE II<br>ROAD AND CONTINUE AS PER (1.4) OR (1.5).   | N M25/MR93, ALONG M<br>NG INTO F16 TREE RO<br>TURN RIGHT INTO F16<br>KWAMASHU HIGHWAY<br>NTERSECTION WITH M  | IR93 AROUND THE CIRCLE, PROCEED STRAIGHT PASSING INANDA<br>AD, ALONG F16 TREE ROAD, TURNING LEFT INTO AN UN-NAMED<br>TREE ROAD, RIGHT INTO NEWLANDS EXPRESS WAY, ALONG<br>(M25), ALONG M25, TURN RIGHT INTO NZ, ALONG NZ, LEFT INTO<br>19 (UMGENI ROAD), LEFT INTO M19, INTO UMGENI ROAD (R102),   |
| 12.3 | INANDA GLEBE/<br>TRAFFIC CIRCLI<br>DRIVE, ALONG<br>INTO ITHENDE I  | E, INTO NEWLANDS EXPRESS WAY (P138), PA<br>BHEKUZULU DRIVE, TURN LEFT INTO A ROAE<br>DRIVE PASSING THE FIRST LEFT, TURNING LE   | ASSING INANDA POLICI<br>D LEADING TO NAMIBIA<br>EFT JUST BEFORE ETH  | NI TAXI RANK ON M25/MR93, ALONG THE M25, PASSING THE<br>E STATION-(INTO EMASTEBHISINI OR TURN LEFT INTO BHEKUZULU<br>AND RETURN TURNING TO BHEKUZULU DRIVE OR TURNING LEFT<br>EMBENI BUTCHERY, ALONG THIS ROAD UNTIL THE T-JUNCTION<br>ND PROCEED TO TAXI RANK IN EMTSHEBHENI ON M25/MR93.   |
| 12.4 | FROM EMTSHEE   | FF-RAMP TO THE M41, RIGHT INTO THE M41,   | 3, INTO KWAMASHU HI<br>ALONG THE M41, LEF  | GHWAY (M25), ALONG THE M25, LEFT INTO THE N2, ALONG THE N2,<br>I INTO AN OFF-RAMP TO UMHLANGA ROCKS DRIVE, LEFT INTO<br>D AN APPROVED TAXI RANK ON TANAGER WAY.  |
| 12.5 | FROM ANY OF T<br>INTO MR93, ALC<br>ALONG THE N3,<br>RIGHT INTO SOU<br>RETURN ROUTE<br>4.1. FROM CENT<br>REVERSE.<br>4.2. FROM SOLE<br>IN 4.1                         | INTO OLD DUTCH ROAD ? (LEFT INTO CENTÉ<br>DIERS WAY AND PROCEED TO SOLDIERS W.<br>S:<br>ENARY ROAD TAXI RANK RETURN TO WEST   | ALONG M25 TURN RIC<br>NARY ROAD AND PRC<br>AY TAXI RANK AND RE<br>ERN FREEWAY, M3 AN<br>D PROCEED TO THE W   | D RETURN TO STARTING POINT ALONG THE SAME ROUTE IN<br>(ESTERN FREEWAY (N3) AND RETURN TO THE STARTING POINT AS   |
|      |  | NG THE MR93, INTO KWAMASHU HIGHWAY (I   |  | NORTH COAST ROAD, INTO UMGENI ROAD AND CONTINUE AS   |
| 12.6 | 22060A21004R0<br>FROM EMTSHEE<br>LEFT INTO AN C<br>UMHLANGA ROO<br>RETURN ROUTE<br>UMHLANGA ROO  | 049219 - EMTSHEBHENI TO DURBAN.<br>HENI TAXI RANK ON M25/MR93, ALONG MR93<br>FF-RAMP TO THE M41, RIGHT INTO THE M41,<br>XS DRIVE, INTO LIGHTHOUSE ROAD, LEFT IN<br>XS TO EMTSHEBHENI<br>OVED TAXI RANK IN TANAGER WAY, ALONG 1  | ALONG THE M41, LEF<br>NTO TANAGER WAY TO   | GHWAY (M25), ALONG THE M25, LEFT INTO THE N2, ALONG THE N2,<br>I INTO AN OFF-RAMP TO UMHLANGA ROCKS DRIVE, LEFT INTO<br>D THE APPROVED TAXI RANK IN TANAGER WAY.<br>INTO LAGOON DRIVE, RIGHT INTO LIGHTHOUSE ROAD, INTO  |
|      | RIGHT INTO THE<br>(M25), RIGHT IN<br>ALTERNATE 2   | TO KWAMASHU HIGHWAY, ALONG M25, INTO  | MR93, AND PROCEED  | G THE N2, LEFT INTO THE OFF-RAMP TO KWAMASHU HIGHWAY<br>TO EMTSHEBHENI TAXI RANK ON M25/MR93.<br>NAST ROAD. INTO KWAMASHU HIGHWAY (M25), ALONG THE M25.  |
|      | INTO MR93 AND<br>RESTRICTION<br>NO SETTING DC  | PROCEED TO EMTSHEBHENI TAXI RANK ON<br>WN OF PASSENGERS ON UMHLANGA ROCKS   | M25/MR93.  | IRN ROAD, INTO KWAMASHU HIGHWAY (M25), ALONG THE M25,  |
| 12.7 | ONLY ON FORW<br>22060A21004R0  | ARD LEG.<br>0049220 - PUTCO DEPORT TO DURBAN VIA M  | SHAYAZAFE.   |  |
|      | FROM EMTSHEE   | 3<br>BHENI TAXI RANK ON M25/MR93, ALONG M25<br>B RIGHT BEFORE DEPART, PROCEED ALONG   | , TURN RIGHT INTO KV   | /AMSHAYAZAFE (OLD CASSIM STORE), PROCEED ALONG THAT<br>IND RETURN TURNING RIGHT INTO M25 AND PROCEED AS IN (1.4)   |

|       |  | transport  |   | ~ A 7FTTF   |
|-------|--|--|---|---|
| 200   |  | transport  |   | GAZETTE   |
| Sh    |  | Department:<br>Transport   |   | LGKZNG48-2023-MAR   |
|       | AND          | Province of KwaZulu-Natal  |   | REGION: ALL   |
| 12.8  | PUTCO DEPORT<br>MEMEORIAL/KW<br>JUST AFTER TH    | /AMAWULA, TURN LEFT INTO A ROAD (<br>E SPORTS GROUND, CONTINEU PASSI   |   | PUTCO DEPORT, ALONG THIS ROAD TURNING LEFT  |
| 12.9  | FROM EMTSHEE<br>AMATIKWE(SS),<br>ALONG N2, LEF   | AND RETURN ALONG M27, TURN LEFT  | INTO MR93, ALONG MR93, INTO KWAMASH   | TURNING RIGHT INTO M27, AND PROCEED TO<br>U HIGHWAY(M25), ALONG M25, RIGHT INTO N2,<br>IDA ROAD, INTO SEA COW LAKE ROAD, RIGHT INTO   |
| 12.10 | 2206OA21004R0                                    | 0049210 - NYONI THWELENYE TO DURI  | BAN   |   |
|       | PROCEED ALON<br>KWAMASHU HIQ<br>ROAD, INTO SEA   | NG ALONG ROAD TO NYONI THWELENY<br>SHWAY(M25), ALONG M25, RIGHT INTO<br>A COW LAKE ROAD, RIGHT INTO NORTI    | THE N2, LEFT INTO INANDA ROAD(M21) OFF<br>H COAST ROAD, INTO UMGENI ROAD AND C  | INTO MR93, ALONG MR93, INTO MR936, INTO<br>-RAMP, LEFT INTO INANDA ROAD, ALONG INANDA<br>ONTINUE AS PER (1.4) OR (1.5) BELOW.   |
| 12.11 | 2206OA21004R0                                    | 0049213 - EMSTHEBHENI TO DURBAN  | /IA EMACHOBENI (INANDA) / GWALA'S HOUS  | SE  |
|       | POLICE STATIO                                    | RTING POINT AT EMSTHABHENI TAXI R<br>N, ALONG NEWLANDS EXPRESS WAY(I<br>MBENI) STORE TO EMEPHENI.            | ANK ON M25/MR93, ALONG MR93,AROUND 1<br>D138), ALONG NEWLANDS EXPRESS WAY, T    | THE CIRCLE, PROCEED STRAIGHT PASSING INANDA<br>URNING LEFT INTO DALMENY ROAD, CONTINUE  |
|       | RETURN.  |  |   |   |
|       | RETURN ALONG<br>N2,LEFT INTO M<br>INTO NORTH CO  | NEWLANDS EXPRESS WAY, INTO MR<br>25 OFF-RAMP, (LEFT INTO M21 (INAND  | 93, ALONG MR93, INTO KWAMASHU HIGHWA<br>A ROAD), ALONG M21, INTO SEA COW LAKE   | WLANDS EXPRESS WAY TO GWALA'S HOUSE AND<br>YY (M25), ALONG M25, RIGHT INTO N2, ALONG<br>ROAD, RIGHT INTO NORTH COAST ROAD, RIGHT<br>ROAD) INTO UMGENI ROAD (R102), ALONG UMGENI         |
| 12.12 | 2206OA21004R0                                    | 0049214 - NGONGWENI TO DURBAN  |   |   |
|       | P138, TURING R<br>CONTINUE ALO<br>OFFICE BUILDIN | IGHT AFTER PASSING EMASTEBHENI,<br>NG THE ROAD TURNING RIGHT INTO O<br>IG AND CONTINUE PASSING ZIMELENI      | CONTINUE ALONG THE ROADP138, TURNIN<br>LD MACHOBENI ROAD, ALONG OLD MACHO       | BENI ROAD, TURN LEFT NEAR THE OLD POST<br>YA PRIMARY SCHOOL. AT THE T-JUNCTION WITH M27   |
| 12.13 | 2206LS2206OA0                                    | 0049231 - RETURN ROUTES: DURBAN 1  | O INANDA (EMTSHEBHENI TAXI RANK)  |   |
|       |  | IU HIGHWAY (M25), INTO MR93 AND PR   |   | VIGENI ROAD (R102) INTO NORTH COAST ROAD,<br>TO ANY OF THE STARTING POINTS MENTIONED IN   |
|       | OR   |  |   |   |
|       |  |  |   | E N3, ALONG THE N3 (WEST BOUND ), INTO THE N2,<br>4.) ABOVE IN REVERSE TO THE STARTING POINT.   |
| 12.14 | 2206LS2206OA0                                    | 0049232 - FROM CENTENARY ROAD TA   | XI RANK.  |   |
|       | RIGHT INTO MA<br>HIGHWAY (M25)<br>IN REVERSE.    | RKET ROAD, LEFT INTO ALICE STREET<br>INTO M93, PROCEED TO EMTSHEBHEI   | , LEFT INTO ALBERT STREET INTO UMGENI<br>NI TAXI RANK AND TO ANY OF THE STARTIN | ROAD, INTO NORTH COAST ROAD, INTO KWAMASHU<br>IG POINTS MENTIONED ON THE FORWARD JOURNEY  |
|       | OR   |  |   |   |
|       |  |  |   | IGATE ROAD, INTO THE N3 ALONG THE N3 (WEST<br>ND PROCEED A IN (1.5) ABOVE IN REVERSE TO THE   |
| 12.15 | FROM ANY OF 1                                    |  |   | LONG THE MR93, INTO KWAMASUH HIGHWAY (M25)  |
| 12.16 | 2206OA21004R0                                    | 0049208 - 1. MTSEBHENI TO DURBAN V   | IA EKUKHANYENI.   |   |
|       | ALONG M27 AND<br>ALONG M25, RIC                  | BHENI TAXI RANK(DESPATCHING POIN<br>D PROCEED INTO EKUKHANYENI, RETU<br>GHT INTO N2, ALONG THE N2, TURNING   | JŔN ALONG M27, TURNING LEFT INTO MR93<br>ELEFT AT THE OFF-RAMP TO M21(INANDA R  | CIRCLE, PROCEED AND TURNING RIGHT INTO M27,<br>, ALONG MR93, INTO KWAMASHU HIGHWAY(M25),<br>.OAD), LEFT INTO INANDA ROAD, INTO SEA COW<br>OR (1.5)BELOW, PICKING UP AND DROPPING OFF EN |
| 12.17 | 2206OA2206LS0                                    | 0049211 - 1.4 MTSHEBHENI TO DURBAN   | N VIA NGOQOKAZI.  |   |
|       | M27, LEFT INTO<br>ROAD)OFF-RAM                   | RTING POINT AT EMTSHEBHENI TAXI R<br>MR93/M25, ALONG M25, INTO KWA-MA<br>IP, LEFT INTO M21, INTO SEA COW LAK | SHU HIGHWAY(M25), TURN RIGHT INTO N2,<br>E ROAD, RIGHT INTO NORTH COAST ROAD,   | THE CIRCLE, TURNING RIGHT INTO M27, ALONG<br>ALONG THE N2, TURN LEFT INTO THE M21 (INANDA<br>INTO SOLDIER'S WAY AND PROCEED TO SOLDIER'S<br>NARY ROAD AND PROCEED TO CENTENARY ROAD     |

|      |  | tranchart   |   | 0.4.75775   |  |
|------|--|---|---|---|--|
| 1    |  | transport   |   | GAZETTE   |  |
| 1    |  | Department:<br>Transport  |   | LGKZNG48-2023-MAR   |  |
|      | Summer Sum   | Province of KwaZulu-Natal   |   | REGION: ALL   |  |
| 1)   | Application Nun  | nber: APP0151279  | 2)  | Gazette Number: LGKZNG48-2023-MAR   |  |
|      | Applicant: HA M<br>ID NO. 63031157   |   | 4)  | Applicant Address:<br>P.O BOX 50055   |  |
|      |  | MUKUKHANYA TAXI OWNERS ASSOCIATION  |   | PORT SHEPSTNE   |  |
| 5)   | Existing Licence   |   | 6)  | 4240<br>Existing Licence Holder Address:  |  |
|      | ID NO. NOT APF   | LICABLE   |   | NOT APPLICABLE  |  |
| 7)   | Type of applicat   | ion: NEW OPERATING LICENCE  | 8)  | Operating Licence Number: NOTAVAILABLE  |  |
| 9)   | Vehicle Type: M  | INIBUS  | 10)   | 1 X 15 (SEATED) + 0 (STANDING)  |  |
| 11)  | Region: UGU-O  |   |   |   |  |
| 12.1 | KZPRERC27170   | 62 - MURCHISON (REHOBOTH) TO PORT SHEPSTONE   |   |   |  |
|      | REHOBOTH AND<br>ALONG THE WA<br>AND TURN PRO<br>RYDER STREET<br>CROSS R102 AN<br>MANDELA DRIVE<br>DESCRIBED.   | DETURN BACK INTO MAIN HARDING ROAD PROCEED T<br>Y TURN RIGHT INTO RYDER STREET ANOTHER RIGHT IN<br>CEED TO PASS MARBURG AND TURN LEFT INTO NELSOT<br>ANOTHER RIGHT INTO DENNIS SHEPSTONE ROAD AND<br>D TURN LEFT INTO SINCLAIR ROAD PICK AND DROP INT<br>E THEN RIGHT INTO RYDER STREET PROCEED INTO POF<br>CHEN RIGHT INTO RYDER STREET PROCEED INTO POF | o Marbur<br>Ito Dennis<br>N Mandela<br>Left Into<br>O Oribi Pl/ | RIGHT INTO D412 ESPERANZER DRIVE PICK AND DROP TO<br>G AND TURN LEFT INTO NELSON MANDELA DRIVE PICK AND DROP<br>SHEPSTONE ROAD AND LEFT INTO CORNER STREET PROCEED<br>DRIVE PICK AND DROP ALONG THE WAY TURN RIGHT INTO<br>CORNER STREET PROCEED AND TURN RIGHT INTO BAZLEY<br>42A THEN PROCEED INTO AIKEN STREET TURN LEFT ON NELSON<br>DNE TAXI RANK AND RETURN BACK USING THE SAME ROUTES AS |  |
| 12.2 | FROM MURCHIS   | 11 - MURCHISON (ORIBI FLATS) TO PORT SHEPSTONE<br>ON TAXI RANK TURN LEFT INTO MAIN HARDING ROAD A<br>JRN AND TURN LEFT INTO MAIN HARDING ROAD PROCE   |   | EFT INTO P262 ORIBI FLATS PICK AND DROP PROCEED TO IDWALA<br>BURG TURN LEFT TO NELSON MANDELA DRIVE   |  |
| 12.3 |  | 60 - MURCHISON (MADAKANE) TO PORT SHEPSTONE   |   |   |  |
|      | WAY AND RETU<br>DRIVE PICK AND<br>STREET PROCE<br>PROCEED INTO   | RN BACK INTO HARDING MAIN ROAD TURN RIGHT PROC<br>DROP ALONG THE WAY TURN RIGHT INTO RYDER STRI<br>ED AND TURN RIGHT INTO BAZLEY CROSS R102 AND TU  | EED INTO N<br>EET ANOTH<br>IRN LEFT IN                          | INTO D1098 INTO MADAKANE AREA PICK AND DROP ALONG THE<br>MARBURG PICK AND DROP. TURN LEFT INTO NELSON MANDELA<br>ER RIGHT INTO DENNIS SHEPSTONE ROAD LEFT INTO CORNER<br>TO SINCLAIR ROAD PICK AND DROP INTO ORIBI PLAZA THEN<br>HT IN RYDER STREET PROCEED INTO PORT SHEPSTONE TAXI  |  |
| 12.4 | KZPRERC27172   | 09 - MURCHISON (JESUS) TO PORT SHEPSTONE  |   |   |  |
|      | AND DROP INTO<br>PICK AND DROP<br>STREET PROCE<br>PROCEED INTO   | SASTI ROAD AND TURN LEFT INTO DAIRY ROAD CROSS<br>ALONG THE WAY TURN RIGHT INTO RYDER STREET AN<br>ED AND TURN RIGHT INTO BAZLEY CROSS R102 AND TU  | 8 P464 INTO<br>IOTHER RIG<br>IRN LEFT IN                        | EFT INTO KWANGWABE PROCEEDING INTO JESUS LOCATION PICK<br>PROTEA ROAD THEN TURN LEFT INTO NELSON MANDELA DRIVE<br>HT INTO DENNIS SHEPSTONE ROAD AND LEFT INTO CORNER<br>TO SINCLAIR ROAD PICK AND DROP INTO ORIBI PLAZA THEN<br>HT INTO RYDER STREET PROCEED INTO PORT SHEPSTONE TAXI   |  |
| 12.5 | KZPRERC27172   | 58 - MURCHISON TO (MBOTSHA) TO PORT SHEPSTONE (A  | ALTERNATI   | VE)   |  |
|      | PASSING MGAN<br>DROP ALONG TI<br>PROCEED AND<br>INTO AIKEN STR   | KA AND TURN BACK INTO MAIN HARDING ROAD PROCEE<br>HE WAY TURN RIGHT INTO RYDER STREET ANOTHER RI<br>FURN RIGHT INTO BAZLEY CROSS R102 AND TURN LEFT   | ED INTO MA<br>GHT INTO D<br>INTO SINC                           | IGHT INTO D1014 PICK AND DROP PROCEED INTO MBOTSHA<br>RBURG TURN LEFT INTO NELSON MANDELA DRIVE AND PICK AND<br>IENNIS SHEPSTONE ROAD AND LEFT INTO CORNER STREET<br>LAIR ROAD PICK AND DROP INTO ORIBI PLAZA THEN PROCEED<br>I/DER STREET PROCEED INTO PORT SHEPSTONE TAXI RANK AND  |  |
| 12.6 | KZPRERC27173   | 07 - MURCHISON TO IZINGOLWENI   |   |   |  |
|      |  |   |   | ONG MAIN HARDING ROAD DROP ALONG THE WAY TURN LEFT<br>NO PASSENGER USING THE SAME ROUTES AS DESCRIBED.  |  |
| 12.7 | KZPRERC27173   | 56 - MURCHISON TO PORT SHEPSTONE  |   |   |  |
|      | FROM MURCHISON TAXI RANK TURN LEFT INTO MAIN HARDING ROAD PICK AND DROP MAVESHE, CROSS ROADS, NKONKA, KWASTHOLE, KING,<br>MASHEMBENI, GANYAZA, NDUNENI, NOBAMBA, JOJI, ABC, NGWABE, NYENYEZI, MERLEWOOD, MARBURG PROCEED ALONG TURN LEFT INTO NELSON<br>MANDELA DRIVE PICK AND DROP ALONG THE WAY TURN RIGHT INTO RYDER STREET ANOTHER RIGHT INTO DENNIS SHEPSTONE ROAD AND LEFT<br>INTO CORNER STREET PROCEED AND TURN RIGHT INTO BAZLEY CROSS R102 AND TURN LEFT INTO SINCLAIR ROAD PICK AND DROP INTO ORIBI<br>PLAZA THEN PROCEED INTO AIKEN STREET TURN LEFT ON NELSON MANDELA DRIVE THEN RIGHT INTO RYDER STREET PORT SHEPSTONE TAXI<br>RANK AND RETURN BACK USING THE SAME ROUTES AS DESCRIBED<br>WITH PASSENGERS. |   |   |   |  |
| 12.8 | KZPRERC27174   | 05 - MURCHISON (ILLOVO MILLS) TO PORT SHEPSTONE   |   |   |  |
|      | PROCEED INTO<br>PROCEED INTO<br>STREET ANOTH<br>AND TURN LEFT  | ILLOVO MILLS AND TURN LEFT INTO PELICAN ROAD AND<br>REYNOLDS STREET AND TURN RIGHT INTO NELSON MA<br>ER RIGHT INTO DENNIS SHEPSTONE ROAD AND LEFT IN  | D TURN RIG<br>NDELA DRI<br>TO CORNEI<br>A THEN PR               | RBURG PICK AND DROP TURN LEFT INTO LEFT INTO P464<br>HT INTO ALBERSVILLE ROAD AND LEFT INTO MEMORIAL ROAD<br>VE PICK AND DROP ALONG THE WAY TURN RIGHT INTO RYDER<br>R STREET PROCEED AND TURN RIGHT INTO BAZLEY CROSS R102<br>OCEED INTO AIKEN STREET TURN LEFT INTO -NELSON MANDELA<br>RANK AND RETURN BACK USING THE SAME ROUTES AS  |  |
| 12.9 | KZPRERC27174   | 54 - MURCHISON (MKHOLOMBE) TO PORT SHEPSTONE  |   |   |  |
|      | ROAD INTO PAL<br>TURN LEFT INTO<br>SHEPSTONE RO<br>PICK AND DROP   | M ROAD (MERLEWOOD) AND TURN RIGHT (UNKNOWN R<br>) NELSON MANDELA DRIVE PICK AND DROP ALONG THE<br>AD AND LEFT INTO CORNER STREET PROCEED AND TU   | OAD) BACK<br>WAY TURN<br>RN RIGHT I<br>TURN LEF                 | EFT INTO MKHOLOMBE RETURN BACK INTO CROSS MAIN HARDING<br>(INTO MAIN HARDING ROAD PROCEED TO PASS MARBURG AND<br>RIGHT INTO RYDER STREET ANOTHER RIGHT INTO DENNIS<br>NTO BAZLEY CROSS R102 AND TURN LEFT INTO SINCLAIR ROAD<br>T ON NELSON MANDELA DRIVE THEN RIGHT INTO RYDER STREET<br>E ROUTES AS DESCRIBED.  |  |

|          |   | <b>transport</b> Department: Transport Province of KwaZulu-Natal   |   | GAZETTE<br>LGKZNG48-2023-MAR<br>REGION: ALL   |  |
|----------|---|--|---|---|--|
| 1)       | Application Num   | ber: APP0151280  | 2)  | Gazette Number: LGKZNG48-2023-MAR   |  |
| 3)       | Applicant: WW N<br>ID NO. 63042255<br>Association: ZAI  |  | 4)  | Applicant Address:<br>P.O BOX 21<br>PORT SHEPSTONE  |  |
| 5)       | Existing Licence<br>ID NO. NOT APP  | Holder: NOT APPLICABLE<br>LICABLE  | 6)  | 4240<br>Existing Licence Holder Address:<br>NOT APPLICABLE  |  |
| 7)<br>9) | Type of applicati<br>Vehicle Type: MI   | on: NEW OPERATING LICENCE<br>NIBUS   | 8)<br>10)   | <b>Operating Licence Number:</b> NOTAVAILABLE<br>1 X 15 (SEATED) + 0 (STANDING)   |  |
| 11)      | Region: UGU-OG  | GWINI  |   |   |  |
|          | REHOBOTH AND<br>ALONG THE WAY<br>AND TURN PROC<br>RYDER STREET<br>CROSS R102 AND  | RETURN BACK INTO MAIN HARDING ROAD PROCEED<br>T TURN RIGHT INTO RYDER STREET ANOTHER RIGHT<br>EED TO PASS MARBURG AND TURN LEFT INTO NELS/<br>ANOTHER RIGHT INTO DENNIS SHEPSTONE ROAD A<br>D TURN LEFT INTO SINCLAIR ROAD PICK AND DROP IN<br>D TURN LEFT INTO SINCLAIR ROAD PICK AND DROP IN | TO MARBUR<br>INTO DENNIS<br>ON MANDELA<br>D LEFT INTO<br>ITO ORIBI PL | RIGHT INTO D412 ESPERANZER DRIVE PICK AND DROP TO<br>G AND TURN LEFT INTO NELSON MANDELA DRIVE PICK AND DROP<br>SHEPSTONE ROAD AND LEFT INTO CORNER STREET PROCEED<br>DRIVE PICK AND DROP ALONG THE WAY TURN RIGHT INTO<br>CORNER STREET PROCEED AND TURN RIGHT INTO BAZLEY<br>AZA THEN PROCEED INTO AIKEN STREET TURN LEFT ON NELSON<br>ONE TAXI RANK AND RETURN BACK USING THE SAME ROUTES AS |  |
| 12.2     | KZPRERC271711   | 1 - MURCHISON (ORIBI FLATS) TO PORT SHEPSTONE  |   |   |  |
|          |   | ON TAXI RANK TURN LEFT INTO MAIN HARDING ROAD<br>IRN AND TURN LEFT INTO MAIN HARDING ROAD PROC   |   | EFT INTO P262 ORIBI FLATS PICK AND DROP PROCEED TO IDWALA<br>RBURG TURN LEFT TO NELSON MANDELA DRIVE.   |  |
| 12.3     |   | 0 - MURCHISON (MADAKANE) TO PORT SHEPSTONE   |   |   |  |
|          | FROM MURCHISON TAXI RANK TURN RIGHT INTO MAIN HARDING ROAD THEN LEFT INTO D1098 INTO MADAKANE AREA PICK AND DROP ALONG THE WAY AND RETURN BACK INTO HARDING MAIN ROAD TURN RIGHT PROCEED INTO MARBURG PICK AND DROP. TURN LEFT INTO NELSON MANDELA DRIVE PICK AND DROP ALONG THE WAY TURN RIGHT INTO RYDER STREET ANOTHER RIGHT INTO DENNIS SHEPSTONE ROAD LEFT INTO CORNER STREET PROCEED AND TURN RIGHT INTO BAZLEY CROSS R102 AND TURN LEFT INTO SINCLAIR ROAD PICK AND DROP INTO ORIBI PLAZA THEN PROCEED INTO AIKEN STREET TURN LEFT ON NELSON MANDELA DRIVE THEN RIGHT INTO AIKEN STREET TURN LEFT ON NELSON MANDELA DRIVE THEN RIGHT INTO AIKEN STREET TURN LEFT INTO SINCLAIR ROAD PICK AND DROP INTO ORIBI PLAZA THEN PROCEED INTO AIKEN STREET TURN LEFT ON NELSON MANDELA DRIVE THEN RIGHT IN RYDER STREET PROCEED INTO PORT SHEPSTONE TAXI RANK AND RETURN BACK USING THE SAME ROUTES AS DESCRIBED. |  |   |   |  |
| 12.4     | FROM MURCHIS<br>AND DROP INTO<br>PICK AND DROP<br>STREET PROCEE<br>PROCEED INTO<br>RANK AND RETU  | SASTI ROAD AND TURN LEFT INTO DAIRY ROAD CRO?<br>ALONG THE WAY TURN RIGHT INTO RYDER STREET A<br>DO AND TURN RIGHT INTO BAZLEY CROSS R102 AND 1<br>AIKEN STREET TURN LEFT ON NELSON MANDELA DRI'<br>RN BACK USING THE SAME ROUTES AS DESCRIBED.  | SS P464 INTC<br>NOTHER RIG<br>TURN LEFT IN<br>VE THEN RIG             | EFT INTO KWANGWABE PROCEEDING INTO JESUS LOCATION PICK<br>PROTEA ROAD THEN TURN LEFT INTO NELSON MANDELA DRIVE<br>GHT INTO DENNIS SHEPSTONE ROAD AND LEFT INTO CORNER<br>ITO SINCLAIR ROAD PICK AND DROP INTO ORIBI PLAZA THEN<br>HT INTO RYDER STREET PROCEED INTO PORT SHEPSTONE TAXI   |  |
| 12.5     | FROM MURCHIS<br>PASSING MGAN<br>DROP ALONG TH<br>PROCEED AND T<br>INTO AIKEN STR  | KA AND TURN BACK INTO MAIN HARDING ROAD PROCI<br>IE WAY TURN RIGHT INTO RYDER STREET ANOTHER F<br>'URN RIGHT INTO BAZLEY CROSS R102 AND TURN LEF   | AND TURN R<br>EED INTO MA<br>RIGHT INTO E<br>T INTO SINC              | VE)<br>IGHT INTO D1014 PICK AND DROP PROCEED INTO MBOTSHA<br>RBURG TURN LEFT INTO NELSON MANDELA DRIVE AND PICK AND<br>DENNIS SHEPSTONE ROAD AND LEFT INTO CORNER STREET<br>LAIR ROAD PICK AND DROP INTO ORIBI PLAZA THEN PROCEED<br>YDER STREET PROCEED INTO PORT SHEPSTONE TAXI RANK AND  |  |
| 12.6     | MURCHISON TAX   |  |   | ONG MAIN HARDING ROAD DROP ALONG THE WAY TURN LEFT<br>NO PASSENGER USING THE SAME ROUTES AS DESCRIBED.  |  |
| 12.7     | FROM MURCHIS<br>MASHEMBENI, G<br>MANDELA DRIVE<br>INTO CORNER S<br>PLAZA THEN PRO   | ANYAZA, NDUNENI, NOBAMBA, JOJI, ABC, NGWABE, N<br>PICK AND DROP ALONG THE WAY TURN RIGHT INTO<br>TREET PROCEED AND TURN RIGHT INTO BAZLEY CRC<br>OCEED INTO AIKEN STREET TURN LEFT ON NELSON M<br>RN BACK USING THE SAME ROUTES AS DESCRIBED   | YENYEZI, ME<br>RYDER STRE<br>SS R102 AND                              | ROP MAVESHE, CROSS ROADS, NKONKA, KWASTHOLE, KING,<br>RLEWOOD, MARBURG PROCEED ALONG TURN LEFT INTO NELSON<br>ET ANOTHER RIGHT INTO DENNIS SHEPSTONE ROAD AND LEFT<br>D TURN LEFT INTO SINCLAIR ROAD PICK AND DROP INTO ORIBI<br>VE THEN RIGHT INTO RYDER STREET PORT SHEPSTONE TAXI  |  |
| 12.8     |   | :rss.<br>5 - MURCHISON (ILLOVO MILLS) TO PORT SHEPSTONE  |   |   |  |
|          | PROCEED INTO I<br>PROCEED INTO I<br>STREET ANOTHE<br>AND TURN LEFT  | LLOVO MILLS AND TURN LEFT INTO PELICAN ROAD AI<br>REYNOLDS STREET AND TURN RIGHT INTO NELSON M<br>ER RIGHT INTO DENNIS SHEPSTONE ROAD AND LEFT<br>INTO SINCLAIR ROAD PICK AND DROP INTO ORIBI PLA  | ND TURN RIG<br>IANDELA DRI<br>INTO CORNE<br>IAZA THEN PR              | RBURG PICK AND DROP TURN LEFT INTO LEFT INTO P464<br>GHT INTO ALBERSVILLE ROAD AND LEFT INTO MEMORIAL ROAD<br>VE PICK AND DROP ALONG THE WAY TURN RIGHT INTO RYDER<br>R STREET PROCEED AND TURN RIGHT INTO BAZLEY CROSS R102<br>OCEED INTO AIKEN STREET TURN LEFT INTO -NELSON MANDELA<br>RANK AND RETURN BACK USING THE SAME ROUTES AS   |  |
| 12.9     | KZPRERC271745   | 4 - MURCHISON (MKHOLOMBE) TO PORT SHEPSTONE  |   |   |  |
|          | ROAD INTO PALM<br>TURN LEFT INTO<br>SHEPSTONE ROA<br>PICK AND DROP  | /I ROAD (MERLEWOOD) AND TURN RIGHT (UNKNOWN<br>NELSON MANDELA DRIVE PICK AND DROP ALONG TH<br>AD AND LEFT INTO CORNER STREET PROCEED AND T   | ROAD) BACH<br>IE WAY TURN<br>URN RIGHT I<br>ET TURN LEF               | EFT INTO MKHOLOMBE RETURN BACK INTO CROSS MAIN HARDING<br>( NTO MAIN HARDING ROAD PROCEED TO PASS MARBURG AND<br>I RIGHT INTO RYDER STREET ANOTHER RIGHT INTO DENNIS<br>NTO BAZLEY CROSS R102 AND TURN LEFT INTO SINCLAIR ROAD<br>T ON NELSON MANDELA DRIVE THEN RIGHT INTO RYDER STREET<br>IE ROLITES AS DESCRIBED   |  |

|      |  | transport   |  | C A ZETTE   |  |
|------|--|---|--|---|--|
| 25   |  | transport<br>Department:  |  | GAZETTE   |  |
| 1    |  | Transport   |  | LGKZNG48-2023-MAR   |  |
|      | ANALINE SAME   | Province of KwaZulu-Natal   |  | REGION: ALL   |  |
| 1)   | Application Nun  | nber: APP0151281  | 2)   | Gazette Number: LGKZNG48-2023-MAR   |  |
|      | Applicant: WW I  |   | 4)   | Applicant Address:<br>P.O BOX 21  |  |
|      |  | MUKUKHANYA TAXI OWNERS ASSOCIATION  |  | PORT SHEPSTONE<br>4240  |  |
| 5)   | Existing Licence<br>ID NO. NOT APF   | e Holder: NOT APPLICABLE<br>PLICABLE  | 6)   | Existing Licence Holder Address:<br>NOT APPLICABLE  |  |
| 7)   | Type of applicat   | tion: NEW OPERATING LICENCE   | 8)   | Operating Licence Number: NOTAVAILABLE  |  |
|      | Vehicle Type: M  | IINIBUS   | 10)  | 1 X 15 (SEATED) + 0 (STANDING)  |  |
| ,    | Region: UGU-O  |   |  |   |  |
| 12.1 |  | 62 - MURCHISON (REHOBOTH) TO PORT SHEPSTONE   |  |   |  |
|      | REHOBOTH ANE<br>ALONG THE WA<br>AND TURN PRO<br>RYDER STREET<br>CROSS R102 AN<br>MANDELA DRIVE<br>DESCRIBED.   | D RETURN BACK INTO MAIN HARDING ROAD PROCEE<br>Y TURN RIGHT INTO RYDER STREET ANOTHER RIGH<br>CEED TO PASS MARBURG AND TURN LEFT INTO NEL<br>ANOTHER RIGHT INTO DENNIS SHEPSTONE ROAD A<br>ID TURN LEFT INTO SINCLAIR ROAD PICK AND DROP<br>E THEN RIGHT INTO RYDER STREET PROCEED INTO | D TO MARBURG<br>T INTO DENNIS<br>SON MANDELA<br>ND LEFT INTO (<br>INTO ORIBI PLA<br>PORT SHEPSTO | RIGHT INTO D412 ESPERANZER DRIVE PICK AND DROP TO<br>6 AND TURN LEFT INTO NELSON MANDELA DRIVE PICK AND DROP<br>SHEPSTONE ROAD AND LEFT INTO CORNER STREET PROCEED<br>DRIVE PICK AND DROP ALONG THE WAY TURN RIGHT INTO<br>CORNER STREET PROCEED AND TURN RIGHT INTO BAZLEY<br>IZA THEN PROCEED INTO AIKEN STREET TURN LEFT ON NELSON<br>DNE TAXI RANK AND RETURN BACK USING THE SAME ROUTES AS |  |
| 12.2 | FROM MURCHIS   | 11 - MURCHISON (ORIBI FLATS) TO PORT SHEPSTON<br>SON TAXI RANK TURN LEFT INTO MAIN HARDING ROA<br>URN AND TURN LEFT INTO MAIN HARDING ROAD PRO  | D AND TURN LE  | EFT INTO P262 ORIBI FLATS PICK AND DROP PROCEED TO IDWALA<br>BURG TURN LEFT TO NELSON MANDELA DRIVE.  |  |
| 12.3 | _  | 60 - MURCHISON (MADAKANE) TO PORT SHEPSTONE   |  |   |  |
|      | WAY AND RETU<br>DRIVE PICK AND<br>STREET PROCE<br>PROCEED INTO   | RN BACK INTO HARDING MAIN ROAD TURN RIGHT PF<br>D DROP ALONG THE WAY TURN RIGHT INTO RYDER S<br>ED AND TURN RIGHT INTO BAZLEY CROSS R102 AND  | ROCEED INTO M<br>STREET ANOTH<br>D TURN LEFT IN<br>RIVE THEN RIGH                                | INTO D1098 INTO MADAKANE AREA PICK AND DROP ALONG THE<br>IARBURG PICK AND DROP. TURN LEFT INTO NELSON MANDELA<br>ER RIGHT INTO DENNIS SHEPSTONE ROAD LEFT INTO CORNER<br>TO SINCLAIR ROAD PICK AND DROP INTO ORIBI PLAZA THEN<br>IT IN RYDER STREET PROCEED INTO PORT SHEPSTONE TAXI  |  |
| 12.4 | KZPRERC271720  | 09 - MURCHISON (JESUS) TO PORT SHEPSTONE  |  |   |  |
|      | AND DROP INTO<br>PICK AND DROP<br>STREET PROCE<br>PROCEED INTO   | ) SASTI ROAD AND TURN LEFT INTO DAIRY ROAD CR<br>P ALONG THE WAY TURN RIGHT INTO RYDER STREET<br>ED AND TURN RIGHT INTO BAZLEY CROSS R102 AND   | OSS P464 INTO<br>ANOTHER RIG<br>TURN LEFT IN<br>RIVE THEN RIGH                                   | EFT INTO KWANGWABE PROCEEDING INTO JESUS LOCATION PICK<br>PROTEA ROAD THEN TURN LEFT INTO NELSON MANDELA DRIVE<br>HT INTO DENNIS SHEPSTONE ROAD AND LEFT INTO CORNER<br>TO SINCLAIR ROAD PICK AND DROP INTO ORIBI PLAZA THEN<br>HT INTO RYDER STREET PROCEED INTO PORT SHEPSTONE TAXI   |  |
| 12.5 | KZPRERC27172   | 58 - MURCHISON TO (MBOTSHA) TO PORT SHEPSTO   | NE (ALTERNATI)   | /E)   |  |
|      | PASSING MGAN<br>DROP ALONG TI<br>PROCEED AND<br>INTO AIKEN STR   | KA AND TURN BACK INTO MAIN HARDING ROAD PRO<br>HE WAY TURN RIGHT INTO RYDER STREET ANOTHEF<br>TURN RIGHT INTO BAZLEY CROSS R102 AND TURN L  | CEED INTO MAI<br>R RIGHT INTO D<br>EFT INTO SINCL  | GHT INTO D1014 PICK AND DROP PROCEED INTO MBOTSHA<br>RBURG TURN LEFT INTO NELSON MANDELA DRIVE AND PICK AND<br>ENNIS SHEPSTONE ROAD AND LEFT INTO CORNER STREET<br>AIR ROAD PICK AND DROP INTO ORIBI PLAZA THEN PROCEED<br>DER STREET PROCEED INTO PORT SHEPSTONE TAXI RANK AND   |  |
| 12.6 |  | 07 - MURCHISON TO IZINGOLWENI   |  |   |  |
|      |  |   |  | ONG MAIN HARDING ROAD DROP ALONG THE WAY TURN LEFT<br>NO PASSENGER USING THE SAME ROUTES AS DESCRIBED.  |  |
| 12.7 |  | 56 - MURCHISON TO PORT SHEPSTONE  |  |   |  |
|      | FROM MURCHISON TAXI RANK TURN LEFT INTO MAIN HARDING ROAD PICK AND DROP MAVESHE, CROSS ROADS, NKONKA, KWASTHOLE, KING,<br>MASHEMBENI, GANYAZA, NDUNENI, NOBAMBA, JOJI, ABC, NGWABE, NYENYEZI, MERLEWOOD, MARBURG PROCEED ALONG TURN LEFT INTO NELSON<br>MANDELA DRIVE PICK AND DROP ALONG THE WAY TURN RIGHT INTO RYDER STREET ANOTHER RIGHT INTO DENNIS SHEPSTONE ROAD AND LEFT<br>INTO CORNER STREET PROCEED AND TURN RIGHT INTO BAZLEY CROSS R102 AND TURN LEFT INTO SINCLAIR ROAD PICK AND DROP INTO ORIBI<br>PLAZA THEN PROCEED INTO AIKEN STREET TURN LEFT ON NELSON MANDELA DRIVE THEN RIGHT INTO RYDER STREET PORT SHEPSTONE TAXI<br>RANK AND RETURN BACK USING THE SAME ROUTES AS DESCRIBED<br>WITH PASSENGERS. |   |  |   |  |
| 12.8 | KZPRERC27174   | 05 - MURCHISON (ILLOVO MILLS) TO PORT SHEPSTO   | NE   |   |  |
|      | PROCEED INTO<br>PROCEED INTO<br>STREET ANOTH<br>AND TURN LEFT<br>DRIVE THEN RIC<br>DESCRIBED.  | ILLOVO MILLS AND TURN LEFT INTO PELICAN ROAD<br>REYNOLDS STREET AND TURN RIGHT INTO NELSON<br>ER RIGHT INTO DENNIS SHEPSTONE ROAD AND LEF<br>I INTO SINCLAIR ROAD PICK AND DROP INTO ORIB P<br>SHT INTO RYDER STREET PROCEED INTO PORT SHE  | AND TURN RIGI<br>I MANDELA DRIV<br>T INTO CORNEF<br>LAZA THEN PRO<br>PSTONE TAXI R               | RBURG PICK AND DROP TURN LEFT INTO LEFT INTO P464<br>HT INTO ALBERSVILLE ROAD AND LEFT INTO MEMORIAL ROAD<br>ZE PICK AND DROP ALONG THE WAY TURN RIGHT INTO RYDER<br>S STREET PROCEED AND TURN RIGHT INTO BAZLEY CROSS R102<br>DCEED INTO AIKEN STREET TURN LEFT INTO -NELSON MANDELA<br>ANK AND RETURN BACK USING THE SAME ROUTES AS   |  |
| 12.9 |  | 54 - MURCHISON (MKHOLOMBE) TO PORT SHEPSTON   |  |   |  |
|      | ROAD INTO PAL<br>TURN LEFT INTO<br>SHEPSTONE RO<br>PICK AND DROP   | M ROAD (MERLEWOOD) AND TURN RIGHT (UNKNOW)<br>O NELSON MANDELA DRIVE PICK AND DROP ALONG<br>DAD AND LEFT INTO CORNER STREET PROCEED AND   | /N ROAD) BACK<br>THE WAY TURN<br>D TURN RIGHT IN<br>EET TURN LEFT                                | FT INTO MKHOLOMBE RETURN BACK INTO CROSS MAIN HARDING<br>INTO MAIN HARDING ROAD PROCEED TO PASS MARBURG AND<br>RIGHT INTO RYDER STREET ANOTHER RIGHT INTO DENNIS<br>ITO BAZLEY CROSS R102 AND TURN LEFT INTO SINCLAIR ROAD<br>I ON NELSON MANDELA DRIVE THEN RIGHT INTO RYDER STREET<br>E ROUTES AS DESCRIBED.  |  |

|           | De<br>Tr   | ransport<br>epartment:<br>ansport<br>ovince of KwaZulu-Natal   |  | GAZETTE<br>LGKZNG48-2023-MAR<br>REGION: ALL   |  |
|-----------|--|--|--|---|--|
| 1)        | Application Number   | : APP0151291   | 2)   | Gazette Number: LGKZNG48-2023-MAR   |  |
| 3)        | Applicant: WW NTU<br>ID NO. 63042255470<br>Association: ZAMU   |  | 4)   | Applicant Address:<br>P.O BOX 21<br>PORT SHEPSTONE  |  |
| 5)        | Existing Licence Ho<br>ID NO. NOT APPLIC.  | Ider: NOT APPLICABLE<br>ABLE   | 6)   | 4240<br>Existing Licence Holder Address:<br>NOT APPLICABLE  |  |
| 7)<br>9)  | Type of application:<br>Vehicle Type: MINIB  | NEW OPERATING LICENCE  | 8)<br>10)  | Operating Licence Number: NOTAVAILABLE<br>1 X 15 (SEATED) + 0 (STANDING)  |  |
| 9)<br>11) | Region: UGU-OGWI   |  | 10)  | TX 13 (SEATED) F 0 (STANDING)   |  |
| 12.1      |  | /URCHISON (REHOBOTH) TO PORT SHEPSTONE   |  |   |  |
|           | REHOBOTH AND RE<br>ALONG THE WAY TU<br>AND TURN PROCEEL<br>RYDER STREET AND<br>CROSS R102 AND TU   | TURN BACK INTO MAIN HARDING ROAD PROCEED TO<br>RN RIGHT INTO RYDER STREET ANOTHER RIGHT IN<br>D TO PASS MARBURG AND TURN LEFT INTO NELSON<br>JTHER RIGHT INTO DENNIS SHEPSTONE ROAD AND<br>IRN LEFT INTO SINCLAIR ROAD PICK AND DROP INTO    | ) Marbur<br>To Dennis<br>I Mandela<br>Left Into<br>) oribi pl. | RIGHT INTO D412 ESPERANZER DRIVE PICK AND DROP TO<br>G AND TURN LEFT INTO NELSON MANDELA DRIVE PICK AND DROP<br>SHEPSTONE ROAD AND LEFT INTO CORNER STREET PROCEED<br>DRIVE PICK AND DROP ALONG THE WAY TURN RIGHT INTO<br>CORNER STREET PROCEED AND TURN RIGHT INTO BAZLEY<br>AZA THEN PROCEED INTO AIKEN STREET TURN LEFT ON NELSON<br>ONE TAXI RANK AND RETURN BACK USING THE SAME ROUTES AS |  |
| 12.2      | KZPRERC2717111 - N   | MURCHISON (ORIBI FLATS) TO PORT SHEPSTONE  |  |   |  |
|           |  | TAXI RANK TURN LEFT INTO MAIN HARDING ROAD AI<br>AND TURN LEFT INTO MAIN HARDING ROAD PROCEI   |  | EFT INTO P262 ORIBI FLATS PICK AND DROP PROCEED TO IDWALA<br>RBURG TURN LEFT TO NELSON MANDELA DRIVE.   |  |
| 12.3      | KZPRERC2717160 - M   | /URCHISON (MADAKANE) TO PORT SHEPSTONE   |  |   |  |
|           | FROM MURCHISON TAXI RANK TURN RIGHT INTO MAIN HARDING ROAD THEN LEFT INTO D1098 INTO MADAKANE AREA PICK AND DROP ALONG THE WAY AND RETURN BACK INTO HARDING MAIN ROAD TURN RIGHT PROCEED INTO MARBURG PICK AND DROP. TURN LEFT INTO NELSON MANDELA DRIVE PICK AND DROP ALONG THE WAY TURN RIGHT INTO RYDER STREET ANOTHER RIGHT INTO DENNIS SHEPSTONE ROAD LEFT INTO CORNER STREET PROCEED AND TURN RIGHT INTO BAZLEY CROSS R102 AND TURN LEFT INTO SINCLAIR ROAD PICK AND DROP INTO ORIBI PLAZA THEN PROCEED INTO AIKEN STREET TURN LEFT ON NELSON MANDELA DRIVE THEN RIGHT INTO SINCLAIR ROAD PICK AND DROP INTO ORIBI PLAZA THEN PROCEED INTO AIKEN STREET TURN LEFT ON NELSON MANDELA DRIVE THEN RIGHT IN RYDER STREET PROCEED INTO PORT SHEPSTONE TAXI RANK AND RETURN BACK USING THE SAME ROUTES AS DESCRIBED. |  |  |   |  |
| 12.4      | FROM MURCHISON<br>AND DROP INTO SAS<br>PICK AND DROP ALC<br>STREET PROCEED A<br>PROCEED INTO AIKE<br>RANK AND RETURN   | STI ROAD AND TURN LEFT INTO DAIRY ROAD CROSS<br>NIG THE WAY TURN RIGHT INTO RYDER STREET AN<br>NID TURN RIGHT INTO BAZLEY CROSS R102 AND TU<br>SN STREET TURN LEFT ON NELSON MANDELA DRIVE<br>BACK USING THE SAME ROUTES AS DESCRIBED.       | P464 INTC<br>OTHER RIG<br>RN LEFT IN<br>THEN RIG               | EFT INTO KWANGWABE PROCEEDING INTO JESUS LOCATION PICK<br>PROTEA ROAD THEN TURN LEFT INTO NELSON MANDELA DRIVE<br>SHT INTO DENNIS SHEPSTONE ROAD AND LEFT INTO CORNER<br>ITO SINCLAIR ROAD PICK AND DROP INTO ORIBI PLAZA THEN<br>HT INTO RYDER STREET PROCEED INTO PORT SHEPSTONE TAXI   |  |
| 12.5      | FROM MURCHISON<br>PASSING MGANKA A<br>DROP ALONG THE W<br>PROCEED AND TURI<br>INTO AIKEN STREET  | ND TURN BACK INTO MAIN HARDING ROAD PROCEE<br>/AY TURN RIGHT INTO RYDER STREET ANOTHER RIC<br>N RIGHT INTO BAZLEY CROSS R102 AND TURN LEFT   | ND TURN R<br>D INTO MA<br>GHT INTO E<br>INTO SINC              | VE)<br>IGHT INTO D1014 PICK AND DROP PROCEED INTO MBOTSHA<br>RBURG TURN LEFT INTO NELSON MANDELA DRIVE AND PICK AND<br>DENNIS SHEPSTONE ROAD AND LEFT INTO CORNER STREET<br>LAIR ROAD PICK AND DROP INTO ORIBI PLAZA THEN PROCEED<br>YDER STREET PROCEED INTO PORT SHEPSTONE TAXI RANK AND  |  |
| 12.6      | MURCHISON TAXI RA  |  |  | ONG MAIN HARDING ROAD DROP ALONG THE WAY TURN LEFT<br>NO PASSENGER USING THE SAME ROUTES AS DESCRIBED.  |  |
| 12.7      | KZPRERC2717356 - N   | JURCHISON TO PORT SHEPSTONE  |  |   |  |
|           | MASHEMBENI, GANY<br>MANDELA DRIVE PIO<br>INTO CORNER STRE<br>PLAZA THEN PROCE  | (AZA, NDUNENI, NOBAMBA, JOJI, ABC, NGWABE, NYE<br>XK AND DROP ALONG THE WAY TURN RIGHT INTO R<br>ET PROCEED AND TURN RIGHT INTO BAZLEY CROSS   | NYEZI, ME<br>DER STRE<br>S R102 AND                            | ROP MAVESHE, CROSS ROADS, NKONKA, KWASTHOLE, KING,<br>RLEWOOD, MARBURG PROCEED ALONG TURN LEFT INTO NELSON<br>ET ANOTHER RIGHT INTO DENNIS SHEPSTONE ROAD AND LEFT<br>D TURN LEFT INTO SINCLAIR ROAD PICK AND DROP INTO ORIBI<br>VE THEN RIGHT INTO RYDER STREET PORT SHEPSTONE TAXI  |  |
| 12.8      |  | MURCHISON (ILLOVO MILLS) TO PORT SHEPSTONE   |  |   |  |
|           | FROM MURCHISON<br>PROCEED INTO ILLO<br>PROCEED INTO REY<br>STREET ANOTHER F<br>AND TURN LEFT INT   | TAXI RANK LEFT INTO MAIN HARDING ROAD PROCEE<br>VO MILLS AND TURN LEFT INTO PELICAN ROAD AND<br>NOLDS STREET AND TURN RIGHT INTO NELSON MA<br>RIGHT INTO DENNIS SHEPSTONE ROAD AND LEFT IN<br>O SINCLAIR ROAD PICK AND DROP INTO ORIBI PLAZ. | ) TURN RIG<br>NDELA DRI<br>TO CORNE<br>A THEN PR               | ARBURG PICK AND DROP TURN LEFT INTO LEFT INTO P464<br>HIT INTO ALBERSVILLE ROAD AND LEFT INTO MEMORIAL ROAD<br>VE PICK AND DROP ALONG THE WAY TURN RIGHT INTO RYDER<br>R STREET PROCEED AND TURN RIGHT INTO BAZLEY CROSS R102<br>OCEED INTO AIKEN STREET TURN LEFT INTO -NELSON MANDELA<br>RANK AND RETURN BACK USING THE SAME ROUTES AS  |  |
| 12.9      | KZPRERC2717454 - N   | MURCHISON (MKHOLOMBE) TO PORT SHEPSTONE  |  |   |  |
|           | ROAD INTO PALM RO<br>TURN LEFT INTO NE<br>SHEPSTONE ROAD A<br>PICK AND DROP INT  | DAD (MERLEWOOD) AND TURN RIGHT (UNKNOWN R<br>LSON MANDELA DRIVE PICK AND DROP ALONG THE<br>AND LEFT INTO CORNER STREET PROCEED AND TU  | OAD) BACH<br>WAY TURN<br>RN RIGHT I<br>TURN LEF                | EFT INTO MKHOLOMBE RETURN BACK INTO CROSS MAIN HARDING<br>(INTO MAIN HARDING ROAD PROCEED TO PASS MARBURG AND<br>I RIGHT INTO RYDER STREET ANOTHER RIGHT INTO DENNIS<br>NTO BAZLEY CROSS R102 AND TURN LEFT INTO SINCLAIR ROAD<br>T ON NELSON MANDELA DRIVE THEN RIGHT INTO RYDER STREET<br>IE ROLITES AS DESCRIBED   |  |

|      |   | <b>transport</b> Department: Transport Province of KwaZulu-Natal   |                     | <b>GAZETTE</b><br>LGKZNG48-2023-MAR<br>REGION: ALL     |
|------|---|--|---------------------|--|
| 1)   | Application Nun                                       | nber: APP0151292   | 2)                  | Gazette Number: LGKZNG48-2023-MAR                      |
| 3)   | Applicant: NS M<br>ID NO. 74101506<br>Association: BE |  | 4)                  | Applicant Address:<br>PO. BOX 361<br>WINTERTON<br>3340 |
| 5)   | Existing Licence<br>ID NO. NOT APP                    | e Holder: NOT APPLICABLE<br>PLICABLE   | 6)                  | Existing Licence Holder Address:<br>NOT APPLICABLE     |
| 7)   | Type of applicat                                      | ion: NEW OPERATING LICENCE   | 8)                  | Operating Licence Number: NOTAVAILABLE                 |
| 9)   | Vehicle Type: M                                       | INIBUS   | 10)                 | 1 X 15 (SEATED) + 0 (STANDING)                         |
| 11)  | Region: UTHUK   | ELA  |                     |  |
| 12.1 | FROM MHLAWA   | 0047648 - MHLWAZINI TO BERGVILLE<br>ZINI TAXI RANK STRAIGHT WITH P394, TURN LE<br>I RANK AND RETURN TO THE SAME ROUTE. | FT TO P10-2, TURN L | EFT TO P11-1, TURN RIGHT TO WEST STREET, TURN LEFT TO  |

## CONTINUES ON PAGE 130 OF BOOK 2

Printed by and obtainable from the Government Printer, Bosman Street, Private Bag X85, Pretoria, 0001. Contact Centre Tel: 012-748 6200. eMail: info.egazette@gpw.gov.za Publications: Tel: (012) 748 6053, 748 6061, 748 6065

This gazette is also available free online at www.gpwonline.co.za



KwaZulu-Natal Province KwaZulu-Natal Provinsie

ISIFUNDAZWE SAKWAZULU-NATALI

## Provincial Gazette • Provinsiale Koerant • Igazethi Yesifundazwe


(Registered at the post office as a newspaper) • (As 'n nuusblad by die poskantoor geregistreer) (Irejistiwee njengephephandaba eposihhovisi)

Vol: 17

PIETERMARITZBURG 30 MARCH 2023 30 MAART 2023

No: 2524

PART 2 OF 2



not be held responsible for the quality of "Hard Copies" or "Electronic Files' submitted for publication purposes



| 2       | Department:<br>Transport<br>Province of Kwaz  |   | GAZETTE<br>LGKZNG48-2023-MAR<br>REGION: ALL  |  |  |
|---------|---|---|--|--|--|
| 1)      | Application Number: APP0151293  | 2)  | Gazette Number: LGKZNG48-2023-MAR  |  |  |
| ,<br>5) | Applicant: SS NDLOVU<br>ID NO. 4711065532085<br>Association: ZAMUKUKHANYA TAXI O  | 4)  | Applicant Address:<br>P.O BOX 1464<br>PORT SHEPSTONE<br>4240   |  |  |
| 5)      | Existing Licence Holder: NOT APPLICA<br>ID NO. NOT APPLICABLE   | BLE 6)  | Existing Licence Holder Address:<br>NOT APPLICABLE   |  |  |
| 7)      | Type of application: NEW OPERATING  | LICENCE 8)  | Operating Licence Number: NOTAVAILABLE   |  |  |
| 9)      | Vehicle Type: MINIBUS   | 10)   | 1 X 15 (SEATED) + 0 (STANDING)   |  |  |
| 2.1     | Region: UGU-OGWINI<br>KZPRERC2717062 - MURCHISON (REHOB   |   |  |  |  |
|         | ALONG THE WAY TURN RIGHT INTO RYDI<br>AND TURN PROCEED TO PASS MARBURC<br>RYDER STREET ANOTHER RIGHT INTO D<br>CROSS R102 AND TURN LEFT INTO SINCI<br>MANDELA DRIVE THEN RIGHT INTO RYDE<br>DESCRIBED.  | IR STREET ANOTHER RIGHT INTO DENNI:<br>AND TURN LEFT INTO NELSON MANDEL<br>INNIS SHEPSTONE ROAD AND LEFT INTO<br>AIR ROAD PICK AND DROP INTO ORIBI PI<br>R STREET PROCEED INTO PORT SHEPST                | SG AND TURN LEFT INTO NELSON MANDELA DRIVE PICK AND DROP<br>S SHEPSTONE ROAD AND LEFT INTO CORNER STREET PROCEED<br>A DRIVE PICK AND DROP ALONG THE WAY TURN RIGHT INTO<br>0 CORNER STREET PROCEED AND TURN RIGHT INTO BAZLEY<br>AZA THEN PROCEED INTO AIKEN STREET TURN LEFT ON NELSON<br>FONE TAXI RANK AND RETURN BACK USING THE SAME ROUTES AS |  |  |
| 12.2    | KZPRERC2717111 - MURCHISON (ORIBI F<br>FROM MURCHISON TAXI RANK TURN LEF  | T INTO MAIN HARDING ROAD AND TURN I   | LEFT INTO P262 ORIBI FLATS PICK AND DROP PROCEED TO IDWALA<br>RBURG TURN LEFT TO NELSON MANDELA DRIVE.   |  |  |
| 2.3     | KZPRERC2717160 - MURCHISON (MADAK   |   | RBURG TURN LEFT TO NELSON MANDELA DRIVE.   |  |  |
|         | FROM MURCHISON TAXI RANK TURN RIGHT INTO MAIN HARDING ROAD THEN LEFT INTO D1098 INTO MADAKANE AREA PICK AND DROP ALONG THE<br>WAY AND RETURN BACK INTO HARDING MAIN ROAD TURN RIGHT PROCEED INTO MARBURG PICK AND DROP. TURN LEFT INTO NELSON MANDELA<br>DRIVE PICK AND DROP ALONG THE WAY TURN RIGHT INTO RYDER STREET ANOTHER RIGHT INTO DENNIS SHEPSTONE ROAD LEFT INTO CORNER<br>STREET PROCEED AND TURN RIGHT INTO BAZLEY CROSS R102 AND TURN LEFT INTO SINCLAIR ROAD PICK AND DROP INTO ORIBI PLAZA THEN<br>PROCEED INTO AIKEN STREET TURN LEFT ON NELSON MANDELA DRIVE THEN RIGHT IN RYDER STREET PROCEED INTO PORT SHEPSTONE TAXI<br>RANK AND RETURN BACK USING THE SAME ROUTES AS DESCRIBED. |   |  |  |  |
| 12.4    | AND DROP INTO SASTI ROAD AND TURN<br>PICK AND DROP ALONG THE WAY TURN I<br>STREET PROCEED AND TURN RIGHT INTO   | T INTO MAIN HARDING ROAD AND TURN I<br>LEFT INTO DAIRY ROAD CROSS P464 INTO<br>RIGHT INTO RYDER STREET ANOTHER RI<br>) BAZLEY CROSS R102 AND TURN LEFT II<br>T ON NELSON MANDELA DRIVE THEN RIC           | LEFT INTO KWANGWABE PROCEEDING INTO JESUS LOCATION PICK<br>O PROTEA ROAD THEN TURN LEFT INTO NELSON MANDELA DRIVE<br>GHT INTO DENNIS SHEPSTONE ROAD AND LEFT INTO CORNER<br>NTO SINCLAIR ROAD PICK AND DROP INTO ORIBI PLAZA THEN<br>BHT INTO RYDER STREET PROCEED INTO PORT SHEPSTONE TAXI  |  |  |
| 12.5    | PASSING MGANKA AND TURN BACK INTO<br>DROP ALONG THE WAY TURN RIGHT INTO<br>PROCEED AND TURN RIGHT INTO BAZLE  | T INTO MAIN HARDING ROAD AND TURN I<br>MAIN HARDING ROAD PROCEED INTO M<br>) RYDER STREET ANOTHER RIGHT INTO<br>' CROSS R102 AND TURN LEFT INTO SING<br>ON MANDELA DRIVE THEN RIGHT INTO R                | IVE)<br>RIGHT INTO D1014 PICK AND DROP PROCEED INTO MBOTSHA<br>ARBURG TURN LEFT INTO NELSON MANDELA DRIVE AND PICK AND<br>DENNIS SHEPSTONE ROAD AND LEFT INTO CORNER STREET<br>CLAIR ROAD PICK AND DROP INTO ORIBI PLAZA THEN PROCEED<br>LYDER STREET PROCEED INTO PORT SHEPSTONE TAXI RANK AND  |  |  |
| 12.6    |   | O MAIN HARDING ROAD AND PROCEED A   | LONG MAIN HARDING ROAD DROP ALONG THE WAY TURN LEFT<br>H NO PASSENGER USING THE SAME ROUTES AS DESCRIBED.  |  |  |
| 12.7    | KZPRERC2717356 - MURCHISON TO POR<br>FROM MURCHISON TAXI RANK TURN LEF<br>MASHEMBENI, GANYAZA, NDUNENI, NOB,<br>MANDELA DRIVE PICK AND DROP ALONG<br>INTO CORNER STREET PROCEED AND T   | SHEPSTONE<br>T INTO MAIN HARDING ROAD PICK AND D<br>MBA, JOJI, ABC, NGWABE, NYENYEZI, MI<br>THE WAY TURN RIGHT INTO RYDER STR<br>IRN RIGHT INTO BAZLEY CROSS R102 AN<br>ET TURN LEFT ON NELSON MANDELA DR | ROP MAVESHE, CROSS ROADS, NKONKA, KWASTHOLE, KING,<br>ERLEWOOD, MARBURG PROCEED ALONG TURN LEFT INTO NELSON<br>EET ANOTHER RIGHT INTO DENNIS SHEPSTONE ROAD AND LEFT<br>D TURN LEFT INTO SINCLAIR ROAD PICK AND DROP INTO ORIBI<br>IVE THEN RIGHT INTO RYDER STREET PORT SHEPSTONE TAXI  |  |  |
| 2.8     | KZPRERC2717405 - MURCHISON (ILLOVO  | MILLS) TO PORT SHEPSTONE  |  |  |  |
|         | FROM MURCHISON TAXI RANK LEFT INTO<br>PROCEED INTO ILLOVO MILLS AND TURN<br>PROCEED INTO REYNOLDS STREET AND<br>STREET ANOTHER RIGHT INTO DENNIS S<br>AND TURN LEFT INTO SINCLAIR ROAD PI   | MAIN HARDING ROAD PROCEED INTO M<br>LEFT INTO PELICAN ROAD AND TURN RI<br>TURN RIGHT INTO NELSON MANDELA DR<br>HEPSTONE ROAD AND LEFT INTO CORNE<br>X AND DROP INTO ORIBI PLAZA THEN PF                   | ARBURG PICK AND DROP TURN LEFT INTO LEFT INTO P464<br>GHT INTO ALBERSVILLE ROAD AND LEFT INTO MEMORIAL ROAD<br>IVE PICK AND DROP ALONG THE WAY TURN RIGHT INTO RYDER<br>I'R STREET PROCEED AND TURN RIGHT INTO BAZLEY CROSS R102<br>ROCEED INTO AIKEN STREET TURN LEFT INTO -NELSON MANDELA<br>RANK AND RETURN BACK USING THE SAME ROUTES AS       |  |  |
| 2.9     | KZPRERC2717454 - MURCHISON (MKHOL   | DMBE) TO PORT SHEPSTONE   |  |  |  |
|         | ROAD INTO PALM ROAD (MERLEWOOD) A<br>TURN LEFT INTO NELSON MANDELA DRIV<br>SHEPSTONE ROAD AND LEFT INTO CORM  | ND TURN RIGHT (UNKNOWN ROAD) BAC<br>E PICK AND DROP ALONG THE WAY TUR<br>ER STREET PROCEED AND TURN RIGHT   | LEFT INTO MKHOLOMBE RETURN BACK INTO CROSS MAIN HARDING<br>K INTO MAIN HARDING ROAD PROCEED TO PASS MARBURG AND<br>N RIGHT INTO RYDER STREET ANOTHER RIGHT INTO DENNIS<br>INTO BAZLEY CROSS R102 AND TURN LEFT INTO SINCLAIR ROAD<br>T ON NELSON MANDELA DRIVE THEN RIGHT INTO RYDER STREET  |  |  |

|      |   | <b>transport</b><br>Department:<br>Transport<br><b>Province of KwaZulu-Natal</b>  |                     | <b>GAZETTE</b><br>LGKZNG48-2023-MAR<br>REGION: ALL     |
|------|---|---|---------------------|--|
| 1)   | Application Nun                                       | nber: APP0151294  | 2)                  | Gazette Number: LGKZNG48-2023-MAR                      |
| 3)   | Applicant: NS M<br>ID NO. 74101500<br>Association: BE |   | 4)                  | Applicant Address:<br>PO. BOX 361<br>WINTERTON<br>3340 |
| 5)   | Existing Licence<br>ID NO. NOT APP                    | 9 Holder: NOT APPLICABLE<br>LICABLE   | 6)                  | Existing Licence Holder Address:<br>NOT APPLICABLE     |
| 7)   | Type of applicat                                      | ion: NEW OPERATING LICENCE  | 8)                  | Operating Licence Number: NOTAVAILABLE                 |
| 9)   | Vehicle Type: M                                       | INIBUS  | 10)                 | 1 X 15 (SEATED) + 0 (STANDING)                         |
| 11)  | Region: UTHUK   | ELA   |                     |  |
| 12.1 | FROM MHLAWA   | 0047648 - MHLWAZINI TO BERGVILLE<br>ZINI TAXI RANK STRAIGHT WITH P394, TURN LEI<br>I RANK AND RETURN TO THE SAME ROUTE. | FT TO P10-2, TURN L | EFT TO P11-1, TURN RIGHT TO WEST STREET, TURN LEFT TO  |

|                 |   | <b>transport</b> Department: Transport Province of KwaZulu-Natal   |   | GAZETTE<br>LGKZNG48-2023-MAR<br>REGION: ALL   |  |
|-----------------|---|--|---|---|--|
| 1)              | Application Nun   | nber: APP0151295   | 2)  | Gazette Number: LGKZNG48-2023-MAR   |  |
| 3)              | Applicant: SS N<br>ID NO. 47110655<br>Association: ZA   |  | 4)  | Applicant Address:<br>P.O BOX 1464<br>PORT SHEPSTONE<br>4240  |  |
| 5)              | Existing Licence<br>ID NO. NOT APP  | 9 Holder: NOT APPLICABLE<br>LICABLE  | 6)  | Existing Licence Holder Address:<br>NOT APPLICABLE  |  |
| 7)<br>9)<br>11) | Type of applicat<br>Vehicle Type: M<br>Region: UGU-00   |  | 8)<br>10)   | <b>Operating Licence Number:</b> NOTAVAILABLE<br>1 X 15 (SEATED) + 0 (STANDING)   |  |
| 12.1            |   | 2 - MURCHISON (REHOBOTH) TO PORT SHEPSTONE   |   |   |  |
|                 | REHOBOTH AND<br>ALONG THE WA<br>AND TURN PRO<br>RYDER STREET<br>CROSS R102 AN   | N RETURN BACK INTO MAIN HARDING ROAD PROCEED T<br>Y TURN RIGHT INTO RYDER STREET ANOTHER RIGHT IN<br>CEED TO PASS MARBURG AND TURN LEFT INTO NELSO<br>ANOTHER RIGHT INTO DENNIS SHEPSTONE ROAD AND<br>D TURN LEFT INTO SINCLAIR ROAD PICK AND DROP INN   | TO MARBUR<br>NTO DENNIS<br>IN MANDELA<br>LEFT INTO<br>TO ORIBI PL | RIGHT INTO D412 ESPERANZER DRIVE PICK AND DROP TO<br>G AND TURN LEFT INTO NELSON MANDELA DRIVE PICK AND DROP<br>SHEPSTONE ROAD AND LEFT INTO CORNER STREET PROCEED<br>DRIVE PICK AND DROP ALONG THE WAY TURN RIGHT INTO<br>CORNER STREET PROCEED AND TURN RIGHT INTO BAZLEY<br>AZA THEN PROCEED INTO AIKEN STREET TURN LEFT ON NELSON<br>ONE TAXI RANK AND RETURN BACK USING THE SAME ROUTES AS |  |
| 12.2            | KZPRERC27171  | 1 - MURCHISON (ORIBI FLATS) TO PORT SHEPSTONE  |   |   |  |
|                 |   | ON TAXI RANK TURN LEFT INTO MAIN HARDING ROAD A<br>JRN AND TURN LEFT INTO MAIN HARDING ROAD PROCE  |   | EFT INTO P262 ORIBI FLATS PICK AND DROP PROCEED TO IDWALA<br>BURG TURN LEFT TO NELSON MANDELA DRIVE.  |  |
| 12.3            | KZPRERC27171  | 0 - MURCHISON (MADAKANE) TO PORT SHEPSTONE   |   |   |  |
|                 | FROM MURCHISON TAXI RANK TURN RIGHT INTO MAIN HARDING ROAD THEN LEFT INTO D1098 INTO MADAKANE AREA PICK AND DROP ALONG THE<br>WAY AND RETURN BACK INTO HARDING MAIN ROAD TURN RIGHT PROCEED INTO MARBURG PICK AND DROP. TURN LEFT INTO NELSON MANDELA<br>DRIVE PICK AND DROP ALONG THE WAY TURN RIGHT INTO RYDER STREET ANOTHER RIGHT INTO DENNIS SHEPSTONE ROAD LEFT INTO CORNER<br>STREET PROCEED AND TURN RIGHT INTO BAZLEY CROSS R102 AND TURN LEFT INTO SINCLAIR ROAD PICK AND DROP INTO ORIBI PLAZA THEN<br>PROCEED INTO AIKEN STREET TURN LEFT ON NELSON MANDELA DRIVE THEN RIGHT IN RYDER STREET PROCEED INTO PORT SHEPSTONE TAXI<br>RANK AND RETURN BACK USING THE SAME ROUTES AS DESCRIBED. |  |   |   |  |
| 12.4            | FROM MURCHIS<br>AND DROP INTO<br>PICK AND DROP<br>STREET PROCE<br>PROCEED INTO  | SASTI ROAD AND TURN LEFT INTO DAIRY ROAD CROS<br>ALONG THE WAY TURN RIGHT INTO RYDER STREET AN<br>ED AND TURN RIGHT INTO BAZLEY CROSS R102 AND TU  | S P464 INTC<br>NOTHER RIG<br>JRN LEFT IN                          | EFT INTO KWANGWABE PROCEEDING INTO JESUS LOCATION PICK<br>PROTEA ROAD THEN TURN LEFT INTO NELSON MANDELA DRIVE<br>HTI INTO DENNIS SHEPSTONE ROAD AND LEFT INTO CORNER<br>ITO SINCLAIR ROAD PICK AND DROP INTO ORIBI PLAZA THEN<br>HT INTO RYDER STREET PROCEED INTO PORT SHEPSTONE TAXI   |  |
| 12.5            | FROM MURCHIS<br>PASSING MGAN<br>DROP ALONG TI<br>PROCEED AND<br>INTO AIKEN STR  | KA AND TURN BACK INTO MAIN HARDING ROAD PROCE<br>HE WAY TURN RIGHT INTO RYDER STREET ANOTHER R<br>FURN RIGHT INTO BAZLEY CROSS R102 AND TURN LEF   | AND TURN R<br>ED INTO MA<br>IGHT INTO E<br>T INTO SINC            | VE)<br>IGHT INTO D1014 PICK AND DROP PROCEED INTO MBOTSHA<br>RBURG TURN LEFT INTO NELSON MANDELA DRIVE AND PICK AND<br>JENNIS SHEPSTONE ROAD AND LEFT INTO CORNER STREET<br>LAIR ROAD PICK AND DROP INTO ORIBI PLAZA THEN PROCEED<br>YDER STREET PROCEED INTO PORT SHEPSTONE TAXI RANK AND  |  |
| 12.6            | MURCHISON TA  |  |   | ONG MAIN HARDING ROAD DROP ALONG THE WAY TURN LEFT  |  |
| 12.7            | _   | 6 - MURCHISON TO PORT SHEPSTONE  |   |   |  |
|                 | MASHEMBENI, O<br>MANDELA DRIVI<br>INTO CORNER S<br>PLAZA THEN PR  | IANYAZA, NDUNENI, NOBAMBA, JOJI, ABC, NGWABE, NY<br>E PICK AND DROP ALONG THE WAY TURN RIGHT INTO F<br>TREET PROCEED AND TURN RIGHT INTO BAZLEY CRO<br>COEED INTO AIKEN STREET TURN LEFT ON NELSON M<br>INN BACK USING THE SAME ROUTES AS DESCRIBED      | ENYEZI, ME<br>RYDER STRE<br>SS R102 ANI                           | ROP MAVESHE, CROSS ROADS, NKONKA, KWASTHOLE, KING,<br>RLEWOOD, MARBURG PROCEED ALONG TURN LEFT INTO NELSON<br>ET ANOTHER RIGHT INTO DENNIS SHEPSTONE ROAD AND LEFT<br>D TURN LEFT INTO SINCLAIR ROAD PICK AND DROP INTO ORIBI<br>VE THEN RIGHT INTO RYDER STREET PORT SHEPSTONE TAXI  |  |
| 12.8            |   | 5 - MURCHISON (ILLOVO MILLS) TO PORT SHEPSTONE   |   |   |  |
|                 | FROM MURCHIS<br>PROCEED INTO<br>PROCEED INTO<br>STREET ANOTH<br>AND TURN LEFT   | ON TAXI RANK LEFT INTO MAIN HARDING ROAD PROCE<br>ILLOVO MILLS AND TURN LEFT INTO PELICAN ROAD AN<br>REYNOLDS STREET AND TURN RIGHT INTO NELSON M<br>ER RIGHT INTO DENNIS SHEPSTONE ROAD AND LEFT IN<br>INTO SINCLAIR ROAD PICK AND DROP INTO ORIBI PLAZ | D TURN RIG<br>ANDELA DRI<br>NTO CORNE<br>ZA THEN PR               | RBURG PICK AND DROP TURN LEFT INTO LEFT INTO P464<br>HT INTO ALBERSVILLE ROAD AND LEFT INTO MEMORIAL ROAD<br>VE PICK AND DROP ALONG THE WAY TURN RIGHT INTO RYDER<br>R STREET PROCEED AND TURN RIGHT INTO BAZLEY CROSS R102<br>OCEED INTO AIKEN STREET TURN LEFT INTO -NELSON MANDELA<br>RANK AND RETURN BACK USING THE SAME ROUTES AS  |  |
| 12.9            | KZPRERC27174  | 4 - MURCHISON (MKHOLOMBE) TO PORT SHEPSTONE  |   |   |  |
|                 | ROAD INTO PAL<br>TURN LEFT INTO<br>SHEPSTONE RO<br>PICK AND DROP  | M ROAD (MERLEWOOD) AND TURN RIGHT (UNKNOWN F<br>) NELSON MANDELA DRIVE PICK AND DROP ALONG THE<br>AD AND LEFT INTO CORNER STREET PROCEED AND TL  | ROAD) BACH<br>E WAY TURN<br>JRN RIGHT I<br>T TURN LEF             | EFT INTO MKHOLOMBE RETURN BACK INTO CROSS MAIN HARDING<br>( INTO MAIN HARDING ROAD PROCEED TO PASS MARBURG AND<br>I RIGHT INTO RYDER STREET ANOTHER RIGHT INTO DENNIS<br>NTO BAZLEY CROSS R102 AND TURN LEFT INTO SINCLAIR ROAD<br>T ON NELSON MANDELA DRIVE THEN RIGHT INTO RYDER STREET<br>IE ROUTES AS DESCRIBED.  |  |

|       |  | <b>transport</b> Department: Transport Province of KwaZulu-Natal  |  | GAZETTE<br>LGKZNG48-2023-MAR<br>REGION: ALL   |  |  |
|-------|--|---|--|---|--|--|
| 1)    | Application Nur  | nber: APP0151297  | 2)   | Gazette Number: LGKZNG48-2023-MAR   |  |  |
| 3)    | Applicant: SB B<br>ID NO. 73050256<br>Association: ZA  |   | 4)   | Applicant Address:<br>P.O BOX 367<br>GAMALAKAHE<br>4249   |  |  |
| 5)    | Existing Licenc<br>ID NO. NOT APP  | e Holder: NOT APPLICABLE<br>PLICABLE  | 6)   | Existing Licence Holder Address:<br>NOT APPLICABLE  |  |  |
| 7)    | Type of applicat   | tion: NEW OPERATING LICENCE   | 8)   | Operating Licence Number: NOTAVAILABLE  |  |  |
| 9)    | Vehicle Type: M  | IINIBUS   | 10)  | 1 X 15 (SEATED) + 0 (STANDING)  |  |  |
| 11)   | Region: UGU-O  | GWINI   |  |   |  |  |
| 12.1  | 22067A22067A0  | 0051981 - PORT SHEPSTONE TO MBOTSHE   |  |   |  |  |
| 12.2  | TO MBOTSHE A   | REA. OFF LOAD AND RETURN ALONG FORWARD ROUTE  |  | T INTO PORT SHEPSTONE OLD MAIN ROAD CR 107 AND PROCEED<br>E.  |  |  |
| 12.2  | FROM PORT SH   |   |  | T INTO PORT SHEPSTONE OLD MAIN ROAD CR 107 PROCEED<br>NKA. OFF LOAD, LOAD AND RETURN ALONG FORWARD ROUTE IN   |  |  |
| 12.3  | _  | 62 - MURCHISON (REHOBOTH) TO PORT SHEPSTONE   |  |   |  |  |
|       | FROM MURCHISON TAXI RANK TURN RIGHT INTO MAIN HARDING ROAD AND TURN RIGHT INTO D412 ESPERANZER DRIVE PICK AND DROP TO<br>REHOBOTH AND RETURN BACK INTO MAIN HARDING ROAD PROCEED TO MARBURG AND TURN LEFT INTO NELSON MANDELA DRIVE PICK AND DROP<br>ALONG THE WAY TURN RIGHT INTO RYDER STREET ANOTHER RIGHT INTO DENNIS SHEPSTONE ROAD AND LEFT INTO CORNER STREET PROCEED<br>AND TURN PROCEED TO PASS MARBURG AND TURN LEFT INTO NELSON MANDELA DRIVE PICK AND DROP ALONG THE WAY TURN RIGHT INTO<br>RYDER STREET ANOTHER RIGHT INTO DENNIS SHEPSTONE ROAD AND LEFT INTO NELSON MANDELA DRIVE PICK AND DROP ALONG THE WAY TURN RIGHT INTO<br>RYDER STREET ANOTHER RIGHT INTO DENNIS SHEPSTONE ROAD AND LEFT INTO CORNER STREET PROCEED AND TURN RIGHT INTO<br>BALL DRIVE THEN RIGHT INTO DENNIS SHEPSTONE ROAD AND LEFT INTO CORNER STREET PROCEED AND TURN RIGHT INTO BALLEY<br>CROSS R102 AND TURN LEFT INTO SINCLAIR ROAD PICK AND DROP INTO ORIBI PLAZA THEN PROCEED INTO AIKEN STREET TURN LEFT ON NELSON<br>MANDELA DRIVE THEN RIGHT INTO RYDER STREET PROCEED INTO PORT SHEPSTONE TAXI RANK AND RETURN BACK USING THE SAME ROUTES AS<br>DESCRIBED. |   |  |   |  |  |
| 12.4  | KZPRERC2717111 - MURCHISON (ORIBI FLATS) TO PORT SHEPSTONE   |   |  |   |  |  |
|       | FROM MURCHISON TAXI RANK TURN LEFT INTO MAIN HARDING ROAD AND TURN LEFT INTO P262 ORIBI FLATS PICK AND DROP PROCEED TO IDWALA<br>MILLS AND RETURN AND TURN LEFT INTO MAIN HARDING ROAD PROCEED TO MARBURG TURN LEFT TO NELSON MANDELA DRIVE.   |   |  |   |  |  |
| 12.5  |  | 60 - MURCHISON (MADAKANE) TO PORT SHEPSTONE   |  |   |  |  |
|       | FROM MURCHISON TAXI RANK TURN RIGHT INTO MAIN HARDING ROAD THEN LEFT INTO D1098 INTO MADAKANE AREA PICK AND DROP ALONG THE<br>WAY AND RETURN BACK INTO HARDING MAIN ROAD TURN RIGHT PROCEED INTO MARBURG PICK AND DROP. TURN LEFT INTO NELSON MANDELA<br>DRIVE PICK AND DROP ALONG THE WAY TURN RIGHT INTO RYDER STREET ANOTHER RIGHT INTO DENNIS SHEPSTONE ROAD LEFT INTO CORNER<br>STREET PROCEED AND TURN RIGHT INTO BAZLEY CROSS R102 AND TURN LEFT INTO SINCLAIR ROAD PICK AND DROP INTO ORIBI PLAZA THEN<br>PROCEED INTO AIKEN STREET TURN LEFT ON NELSON MANDELA DRIVE THEN RIGHT IN RYDER STREET PROCEED INTO PORT SHEPSTONE TAXI<br>RANK AND RETURN BACK USING THE SAME ROUTES AS DESCRIBED.  |   |  |   |  |  |
| 12.6  | KZPRERC27172   | 09 - MURCHISON (JESUS) TO PORT SHEPSTONE  |  |   |  |  |
|       | AND DROP INTO<br>PICK AND DROP<br>STREET PROCE<br>PROCEED INTO   | ) SASTI ROAD AND TURN LEFT INTO DAIRY ROAD CROS<br>P ALONG THE WAY TURN RIGHT INTO RYDER STREET AI<br>ED AND TURN RIGHT INTO BAZLEY CROSS R102 AND TI   | S P464 INTC<br>NOTHER RIC<br>URN LEFT IN             | EFT INTO KWANGWABE PROCEEDING INTO JESUS LOCATION PICK<br>PROTEA ROAD THEN TURN LEFT INTO NELSON MANDELA DRIVE<br>HTI INTO DENNIS SHEPSTONE ROAD AND LEFT INTO CORNER<br>ITO SINCLAIR ROAD PICK AND DROP INTO ORIBI PLAZA THEN<br>HT INTO RYDER STREET PROCEED INTO PORT SHEPSTONE TAXI   |  |  |
| 12.7  | KZPRERC27172   | 58 - MURCHISON TO (MBOTSHA) TO PORT SHEPSTONE   | (ALTERNATI   | VE)   |  |  |
|       | PASSING MGAN<br>DROP ALONG T<br>PROCEED AND<br>INTO AIKEN STF  | KA AND TURN BACK INTO MAIN HARDING ROAD PROCE<br>HE WAY TURN RIGHT INTO RYDER STREET ANOTHER R<br>TURN RIGHT INTO BAZLEY CROSS R102 AND TURN LEF  | ED INTO MA<br>RIGHT INTO E<br>T INTO SINC            | IGHT INTO D1014 PICK AND DROP PROCEED INTO MBOTSHA<br>RBURG TURN LEFT INTO NELSON MANDELA DRIVE AND PICK AND<br>DENNIS SHEPSTONE ROAD AND LEFT INTO CORNER STREET<br>LAIR ROAD PICK AND DROP INTO ORIBI PLAZA THEN PROCEED<br>YDER STREET PROCEED INTO PORT SHEPSTONE TAXI RANK AND   |  |  |
| 12.8  |  | 07 - MURCHISON TO IZINGOLWENI   |  |   |  |  |
|       |  |   |  | ONG MAIN HARDING ROAD DROP ALONG THE WAY TURN LEFT NO PASSENGER USING THE SAME ROUTES AS DESCRIBED.   |  |  |
| 12.9  | KZPRERC27173   | 56 - MURCHISON TO PORT SHEPSTONE  |  |   |  |  |
|       | MASHEMBENI, C<br>MANDELA DRIV<br>INTO CORNER S<br>PLAZA THEN PR  | SANYAZA, NDUNENI, NOBAMBA, JOJI, ABC, NGWABE, NY<br>E PICK AND DROP ALONG THE WAY TURN RIGHT INTO<br>STREET PROCEED AND TURN RIGHT INTO BAZLEY CRO:<br>COCEED INTO AIKEN STREET TURN LEFT ON NELSON M.<br>JRN BACK USING THE SAME ROUTES AS DESCRIBED | (ENYEZI, ME<br>RYDER STRE<br>SS R102 ANI             | ROP MAVESHE, CROSS ROADS, NKONKA, KWASTHOLE, KING,<br>RLEWOOD, MARBURG PROCEED ALONG TURN LEFT INTO NELSON<br>SET ANOTHER RIGHT INTO DENNIS SHEPSTONE ROAD AND LEFT<br>J TURN LEFT INTO SINCLAIR ROAD PICK AND DROP INTO ORIBI<br>VE THEN RIGHT INTO RYDER STREET PORT SHEPSTONE TAXI   |  |  |
| 12.10 | KZPRERC27174   | 05 - MURCHISON (ILLOVO MILLS) TO PORT SHEPSTONE   |  |   |  |  |
|       | PROCEED INTO<br>PROCEED INTO<br>STREET ANOTH<br>AND TURN LEFT  | ILLOVO MILLS AND TURN LEFT INTO PELICAN ROAD AN<br>REYNOLDS STREET AND TURN RIGHT INTO NELSON M.<br>ER RIGHT INTO DENNIS SHEPSTONE ROAD AND LEFT II<br>TINTO SINCLAIR ROAD PICK AND DROP INTO ORIBI PLA.  | ID TURN RIG<br>ANDELA DRI<br>NTO CORNE<br>ZA THEN PR | ARBURG PICK AND DROP TURN LEFT INTO LEFT INTO P464<br>HT INTO ALBERSVILLE ROAD AND LEFT INTO MEMORIAL ROAD<br>VE PICK AND DROP ALONG THE WAY TURN RIGHT INTO RYDER<br>R STREET PROCEED AND TURN RIGHT INTO BAZLEY CROSS R102<br>OCEED INTO AIKEN STREET TURN LEFT INTO -NELSON MANDELA<br>RANK AND RETURN BACK USING THE SAME ROUTES AS |  |  |



GAZETTE

LGKZNG48-2023-MAR

REGION: ALL

12.11 KZPRERC2717454 - MURCHISON (MKHOLOMBE) TO PORT SHEPSTONE

FROM MURCHISON TAXI RANK TURN LEFT INTO MAIN HARDING ROAD AND TURN LEFT INTO MKHOLOMBE RETURN BACK INTO CROSS MAIN HARDING ROAD INTO PALM ROAD (MERLEWOOD) AND TURN RIGHT (UNKNOWN ROAD) BACK INTO MAIN HARDING ROAD PROCEED TO PASS MARBURG AND TURN LEFT INTO NELSON MANDELA DRIVE PICK AND DROP ALONG THE WAY TURN RIGHT INTO RYDER STREET ANOTHER RIGHT INTO DENNIS SHEPSTONE ROAD AND LEFT INTO CORNER STREET PROCEED AND TURN RIGHT INTO BAZLEY CROSS R102 AND TURN LEFT INTO SINCLAIR ROAD PICK AND DROP INTO ORIBI PLAZA THEN PROCEED INTO AKEN STREET TURN LEFT ON NELSON MANDELA DRIVE THEN RIGHT INTO RYDER STREET PROCEED INTO PORT SHEPSTONE TAXI RANK AND RETURN BACK USING THE SAME ROUTES AS DESCRIBED.

|      | <b>transport</b> Department:         Transport         Province of KwaZulu-Natal  |                  | GAZETTE<br>LGKZNG48-2023-MAR<br>REGION: ALL            |
|------|---|------------------|--|
| 1)   | Application Number: APP0151298  | 2)               | Gazette Number: LGKZNG48-2023-MAR                      |
| 3)   | Applicant: NS MBHELE<br>ID NO. 7410150608085<br>Association: BERGVILLE TAXI ASSOCIATION   | 4)               | Applicant Address:<br>PO. BOX 397<br>BERGVILLE<br>3350 |
| 5)   | Existing Licence Holder: NOT APPLICABLE<br>ID NO. NOT APPLICABLE  | 6)               | Existing Licence Holder Address:<br>NOT APPLICABLE     |
| 7)   | Type of application: NEW OPERATING LICENCE  | 8)               | Operating Licence Number: NOTAVAILABLE                 |
| 9)   | Vehicle Type: MINIBUS   | 10)              | 1 X 15 (SEATED) + 0 (STANDING)                         |
| 11)  | Region: UTHUKELA  |                  |  |
| 12.1 | 2202F72202EN10047637 - EMMAUSE- ESTCOURT<br>FROM EMMAUSE TAXI RANK STRAIGHT WITH P394, TURN RIGHT INTO<br>RIGHT INTO ESTCOURT TAXI RANK AND RETURN INTO THE SAME RU |                  | FT INTO SHEPSTONE AVENUE, TURN RIGHT INTO LABERT, TURN |
| 12.2 | 2203AW21001900047648 - MHLWAZINI TO BERGVILLE<br>FROM MHLAWAZINI TAXI RANK STRAIGHT WITH P394, TURN LEFT TO<br>BERGVILLE TAXI RANK AND RETURN TO THE SAME ROUTE.    | 9 P10-2, TURN LI | EFT TO P11-1, TURN RIGHT TO WEST STREET, TURN LEFT TO  |

|      |   | <b>transport</b><br>Department:<br>Transport<br><b>Province of KwaZulu-Natal</b>   |  |                       | GAZETTE<br>LGKZNG48-2023-MAR<br>REGION: ALL  |
|------|---|--|--|-----------------------|--|
| 1)   | Application Nur   | nber: APP0151299   | 2)   |                       | Gazette Number: LGKZNG48-2023-MAR  |
| 3)   | Applicant: BM N<br>ID NO. 65110252<br>Association: MT   |  | 4)   |                       | Applicant Address:<br>HIBBERDENE<br>4186   |
| 5)   | Existing Licence<br>ID NO. NOT APP  | e Holder: NOT APPLICABLE<br>PLICABLE   | 6)   |                       | Existing Licence Holder Address:<br>NOT APPLICABLE   |
| 7)   | Type of applicat  | tion: NEW OPERATING LICENCE  | 8)   |                       | Operating Licence Number: NOTAVAILABLE   |
| 9)   | Vehicle Type: M   | INIBUS   | 10   | )                     | 1 X 15 (SEATED) + 0 (STANDING)   |
| 11)  | Region: UGU-O   | GWINI  |  |                       |  |
| 12.1 | 22064C21004R1   | 0049099 - MTWALUME TO DURBAN METRO   |  |                       |  |
|      | MOORE ROAD C<br>CANONGATE RO<br>FROM AN APPR<br>STREET, RIGHT   | )FF-RAMP, RIGHT INTO WARWICK AVENUE<br>)AD AND WARWICK AVENUE AND RETURN<br>OVED TAXI RANK AT THE CORNER OF WAR  | , LEFT INTO ETNA LAN<br>AS PER 1.1.<br>RWICK AVENUE AND C                      |                       | NG THE N2, INTO M4 (ALBERT LUTHULI FREEWAY), LEFT INTO<br>AND PROCEED TO AN APPROVED TAXI RANK AT THE CORNER OF<br>NGATE ROAD, LEFT INTO WARWICK AVENUE, RIGHT INTO ALICE<br>LUTHULI FREEWAY) ALONG THE M4, INTO THE M2 AND PROCEED                      |
| 12.2 |   | 0049100 - MTWALUME TO PORT SHEPSTON  | ١E   |                       |  |
|      | FROM MTWALUME TAXI RANK, ALONG ISIPOFU ROAD TO OLD MAIN ROAD (PORT SHEPSTONE AND HIBBERDENE) LEFT INTO HIBBERDENE SPAR TAXI<br>RANK (DROP AND PICK UP) LEFT INTO PORT SHEPSTONE OLD MAIN ROAD, TURN RIGHT INTO BAISLY STREET, RIGHT INTO CONNOR STREET, LEFT<br>INTO REYNOLD STREET, LEFT INTO NELSON MANDELA AVENUE, RIGHT INTO PORT SHEPSTONE TAXI RANK.<br>OR<br>ALONG MAIN ROAD, RIGHT INTO ANGLICAN CHURCH ROAD, LEFT INTO NELSON MANDELA AVENUE, RIGHT INTO PORT SHEPSTONE TAXI RANK.<br>OR<br>ALONG MARBURGH ROAD INTO INDUSTRIAL AREA, DROP AND PICK AND RETURN INTO PORT SHEPSTONE TAXI RANK ALONG THE SAME ROUTE.   |  |  |                       |  |
|      | AND INTO ISIPO<br>OR<br>LEFT INTO ISIPO<br>OR<br>FROM MTWALU  | I MANDELA AVENUE RIGHT INTO REYNOLD<br>FU OLD MAIN ROAD TO UMZUMBE MAGEST<br>OFU ROAD TO MABHELENI SHAYA MOYA TA<br>ME TAXI RANK ALONG KWAHLONGWA TRIB<br>, LEFT INTO CONNOR STREET ALONG RIGF | TERIAL DISTRICT COU<br>AXI RANK, DROP AND<br>BAL AUTHORITY ROAD                | IRT .<br>PICł<br>, RI | XEN STREET LEFT INTO DURBAN OLD MAIN ROAD TO HIBBERDENE<br>AT TURTON INTO MTWALUME TAXI RANK.<br>K UP, AND RETURN TO MTWALUME TAXI RANK.<br>IGHT INTO PORT SHEPSTONE OLD MAIN ROAD, RIGHT INTO<br>ET INTO PORT SHEPSTONE TAXI RANK AND RETURN ALONG SAME |
| 12.3 |   |  |  |                       |  |
|      | 22064C22063U00047688 - 1.7 FROM MTWALUME TAXI RANK TO UMZUMBE<br>ALONG ISIPOFU ROAD P73 ALONG LEFT TURN INTO PEAKSTONE D895, ALONG LEFT TURN MSWILILI D946, ALONG RETURN FROM KWAHLONGWA<br>STORE PICK AND DROP BACK TO MORRISONS CLINIC TAXI RANK D949 LEFT TURN INTO ETSHENI D950 PICK AND DROP ALONG KWAHLONGWA<br>TRIBAL AUTHORITY TO HIBBERDENE.<br>-OR-<br>ALONG KWAHLONGWA TRIBAL AUTHORITY ROAD RIGHT TURN INTO PORT SHEPSTONE OLD MAIN ROAD RIGHT TURN INTO BAISLY STREET ALONG<br>LEFT TURN INTO CONNOR STREET ALONG RIGHT TURN TO REYNOLD STREET ALONG LEFT TURN TO PORT SHEPSTONE TAXI RANK.<br>RETURN JOURNEY<br>USE THE SAME ROUTES AS ABOVE. ALL LOCAL ROUTES DROP AND PICK UPS. |  |  |                       |  |
| 12.4 |   | 0047687 - MTWALUME TO HIBBERDENE   |  |                       |  |
|      |   | JME TAXI RANK TO HIBBERDENE LEFT TUR<br>AY ALONG LEFT TURN INTO HIBBERDENE   |  | ) MA                  | AIN ROAD, RIGHT TURN INTO MTWALUME STATION 79 RIGHT TURN   |
| 12.5 | 22064C22066V10  | 0049101 - MTWALUME TO UMZINTO  |  |                       |  |
|      | INTO IFAFA BEA<br>ALONG R104 WE<br>OR<br>FROM MTWALU<br>UMZINTO MAIN<br>OR  | CH, NO R84 (DROP AND PICK UP) AND RET<br>EST, RIGHT INTO UMZINTO AND PROCEED<br>ME TAXI RANK LEFT INTO AND ALONG UMZ<br>ROAD AND PROCEED RIGHT INTO UMZINTO                                    | URN TO N2 FREEWAY<br>TO UMZINTO TAXI RAI<br>INTO OLD MAIN ROAL<br>D TAXI RANK. | ', AL<br>NK.<br>), LE | T INTO MTWALUME STATION, NO 79, LEFT INTO N2 FREEWAY, LEFT<br>LONG N2, LEFT INTO PARK RYNIE AND PROCEED TO UMZINTO<br>EFT INTO ESPERANZA MAIN ROAD TO UMZINTO, RIGHT INTO<br>TAL, RIGHT TURN INTO SCOTTBURGH TAXI RANK, DROP OFF, AND                    |
|      | PROCEED ALON<br>RETURN JOURN<br>ALONG MAIN RO<br>INTO N2 FREEW<br>ROAD ALONG IS   | IG THE SAME ROUTE TO UMZINTO.<br>IEY:<br>JAD, R104 FROM UMZINTO, LEFT INTO PAR   | K RYNIE ROAD RIGHT<br>DNG MTWALUME WES   | INT                   | TO N2 FREEWAY, LEFT INTO IFAFA BEACH, R84 DROP AND RETURN<br>IDE OF MTWALUME R79 LEFT INTO PORT SHESPTONE OLD MAIN   |
|      | OR<br>FROM UMZINTO  | TAXI RANK ALONG MAIN ROAD RIGHT TUR  | RN INTO HIBBERDENE   | OLI                   | D MAIN RIGHT INTO MTWALUME TAXI RANK.  |

|      |                                | transport<br>Department:<br>Transport<br>Province of KwaZulu-Natal | I   | GAZETTE<br>LGKZNG48-2023-MAR<br>REGION: ALL |
|------|--------------------------------|--|---|---|
| 12.6 | 2206LS22066V10                 | 047685 - MTWALUME TO UMZINTO                                       |   |   |
|      | IFAFA BEACH NO                 |  | RIGHT TURN INTO MTWALUME STATION NO.79,LE<br>FREEWAY ALONG LEFT TURN INTO PARK RYNIE L<br>JRN INTO UMZINTO TAXI RANK.                                       |   |
|      | RIGHT INTO UM2<br>SCOTTBURGH H | ZINTO MAIN ROAD ALONG RIGHT TUR                                    | ITO OLD MAIN ROAD ALONG LEFT TURN INTO ESI<br>NINTO UMZINTO TAXI RANK OR RIGHT TURN INTO<br>RGH HOSPITAL RIGHT TURN INTO SCOTTBURGH<br>O UMZINTO TAXI RANK. | O PARK RYNIE OLD MAIN ROAD ALONG            |
|      | BACK INTO N2 F                 | AD UMZINTO LEFT TURN INTO PARK F                                   | RYNIE ROAD RIGHT TURN INTO N2 FREEWAY ALC<br>RIGHT TURN ALONG MTWALUME 79 LEFT TURN II  |   |
|      | -OR-                           |  |   |   |
|      | RETURN FROM<br>RANK.           | UMZINTO TAXI RANK ALONG MAIN RO/                                   | AD RIGHT TURN INTO HIBBERDENE OLD MAIN RO   | AD ALONG RIGHT TURNS MTWALUME TAXI          |
| 12.7 | 2206LS22067A10                 | 0047684 - MTWALUME TO PORT SHEPS                                   | TONE  |   |
|      | DROP AND PICK                  | UP THEN TURN LEFT INTO PORT SHE<br>LEFT TURN INTO REYNOLD STREET A | OAD PORT SHEPSTONE AND HIBBERDENE TURN<br>PSTONE OLD MAIN ROAD ALONG RIGHT TURN IN<br>LONG LEFT TURN INTO NELSON MANDELA AVEN                               | ITO BAISLY STREET RIGHT TURN INTO CONNOR    |
|      | -OR-                           |  |   |   |
|      |                                |  | I CHURCH ROAD ALONG LEFT TURN INTO NELSO<br>ROAD INTO FACTORIES DROP AND PICK BACK II   |   |

|      |   | <b>transport</b><br>Department:<br>Transport<br><b>Province of KwaZulu-Natal</b>                                |                                   | <b>GAZETTE</b><br>LGKZNG48-2023-MAR<br>REGION: ALL   |  |  |
|------|---|---|-----------------------------------|--|--|--|
| 1)   | Application Nur   | nber: APP0151302  | 2)                                | Gazette Number: LGKZNG48-2023-MAR  |  |  |
| 3)   | Applicant: NP M<br>ID NO. 9009061   | IZIBOMVU  | 4)                                | Applicant Address:<br>P.O BOX 28441<br>SEZELA<br>4215  |  |  |
| 5)   | Existing Licenc<br>ID NO. 4508195   | e Holder: MG LUTHULI<br>314081  | 6)                                | Existing Licence Holder Address:<br>PO BOX 11254<br>UMZINTO<br>KWAZULU-NATAL<br>4200   |  |  |
| 7)   | Type of applica   | tion: NORMAL TRANSFER   | 8)                                | Operating Licence Number: LGKZN1003001751  |  |  |
| 9)   | Vehicle Type: N   | IINIBUS   | 10)                               | 1 X 15 (SEATED) + 0 (STANDING)   |  |  |
| 11)  | Region: UGU-O   | GWINI   | ·                                 |  |  |  |
| 12.1 | 2206LS22067A1   | 0047684 - MTWALUME TO PORT SHEPSTONE  |                                   |  |  |  |
|      | DROP AND PICH<br>STREET ALONG<br>SHEPSTONE TA   | ( UP THEN TURN LEFT INTO PORT SHEPSTONE OL<br>I LEFT TURN INTO REYNOLD STREET ALONG LEFT                        | D MAIN ROAD ALC                   | HIBBERDENE TURN LEFT INTO HIBBERDENE SPAR TAXI RANK<br>NG RIGHT TURN INTO BAISLY STREET RIGHT TURN INTO CONNOR<br>ON MANDELA AVENUE ALONG RIGHT TURN INTO PORT |  |  |
|      | -OR-  |   |                                   |  |  |  |
|      | ALONG OLD MA  | IN ROAD, RIGHT TURN INTO ANGLICAN CHURCH R  | OAD ALONG LEFT                    | TURN INTO NELSON MANDELA AVENUE ALONG RIGHT TURN INTO<br>P AND PICK BACK INTO PORT SHEPSTONETAXI RANK.   |  |  |
| 12.2 | -   | 0047685 - MTWALUME TO UMZINTO   | THOTOMES DRU                      |  |  |  |
|      | FROM MTWALUME ALONG OLD MAIN ROAD UMZINTO RIGHT TURN INTO MTWALUME STATION NO.79,LEFT TURN INTO N2 FREEWAY LEFT TURN INTO<br>IFAFA BEACH NO.84 DROP AND PICK UP BACK TO N2 FREEWAY ALONG LEFT TURN INTO PARK RYNIE UMZINTO 104 ALONG WEST OF PARK RYNIE TO<br>UMZINTO, RIGHT TURN INTO UMZINTO ALONG LEFT TURN INTO UMZINTO TAXI RANK.  |   |                                   |  |  |  |
|      | -OR-  |   |                                   |  |  |  |
|      | FROM MTWALUME TAXI RANK LEFT TURN INTO UMZINTO OLD MAIN ROAD ALONG LEFT TURN INTO ESPERANZA MAIN ROAD TO UMZINTO ALONG<br>RIGHT INTO UMZINTO MAIN ROAD ALONG RIGHT TURN INTO UMZINTO TAXI RANK OR RIGHT TURN INTO PARK RYNIE OLD MAIN ROAD ALONG<br>SCOTTBURGH HOSPITAL RIGHT TURN INTO SCOTTBURGH HOSPITAL RIGHT TURN INTO SCOTTBURGH TAXI RANK DROP OFF OR ALONG<br>PENNINGTON DROP OFF RENISHAW STATION BACK TO UMZINTO TAXI RANK. |   |                                   |  |  |  |
|      | RETURN JOURNEY<br>ALONG MAIN ROAD UMZINTO LEFT TURN INTO PARK RYNIE ROAD RIGHT TURN INTO N2 FREEWAY ALONG LEFT TURN INTO IFAFA BEACH 84 DROP<br>BACK INTO N2 FREEWAY LEFT TURN INTO UMZUMBE RIGHT TURN ALONG MTWALUME 79 LEFT TURN INTO PORT SHEPSTONE OLD MAIN ROAD<br>ALONG RIGHT TURN INTO MTWALUME TAXI RANK.   |   |                                   |  |  |  |
|      | -OR-  |   |                                   |  |  |  |
|      | RETURN FROM<br>RANK.  | UMZINTO TAXI RANK ALONG MAIN ROAD RIGHT TU  | JRN INTO HIBBER                   | DENE OLD MAIN ROAD ALONG RIGHT TURNS MTWALUME TAXI   |  |  |
| 12.3 |   | 0047687 - MTWALUME TO HIBBERDENE  |                                   |  |  |  |
|      |   | JME TAXI RANK TO HIBBERDENE LEFT TURN INTO<br>AY ALONG LEFT TURN INTO HIBBERDENE SPAR T                         |                                   | AIN ROAD, RIGHT TURN INTO MTWALUME STATION 79 RIGHT TURN   |  |  |
| 12.4 | 22064C22063U0   | 0047688 - 1.7 FROM MTWALUME TAXI RANK TO UM   | ZUMBE                             |  |  |  |
|      | STORE PICK AN   | I ROAD P73 ALONG LEFT TURN INTO PEAKSTONE I<br>D DROP BACK TO MORRISONS CLINIC TAXI RANK<br>RITY TO HIBBERDENE. | D895, ALONG LEF<br>D949 LEFT TURN | T TURN MSWILILI D946, ALONG RETURN FROM KWAHLONGWA<br>INTO ETSHENI D950 PICK AND DROP ALONG KWAHLONGWA   |  |  |
|      | ALONG KWAHLONGWA TRIBAL AUTHORITY ROAD RIGHT TURN INTO PORT SHEPSTONE OLD MAIN ROAD RIGHT TURN INTO BAISLY STREET ALONG<br>LEFT TURN INTO CONNOR STREET ALONG RIGHT TURN TO REYNOLD STREET ALONG LEFT TURN TO PORT SHEPSTONE TAXI RANK.   |   |                                   |  |  |  |
|      | RETURN JOURN  | IEY<br>ROUTES AS ABOVE. ALL LOCAL ROUTES DROP AN  | ND PICK UPS.                      |  |  |  |
| 12.5 |   | 0049099 - MTWALUME TO DURBAN METRO  |                                   |  |  |  |
|      | MOORE ROAD (  |   | NTO ETNA LANE A                   | IG THE N2, INTO M4 (ALBERT LUTHULI FREEWAY), LEFT INTO<br>ND PROCEED TO AN APPROVED TAXI RANK AT THE CORNER OF   |  |  |
|      | STREET, RIGHT   |   |                                   | NGATE ROAD, LEFT INTO WARWICK AVENUE, RIGHT INTO ALICE<br>UTHULI FREEWAY) ALONG THE M4, INTO THE M2 AND PROCEED  |  |  |

| ~ \@p4    |  |
|-----------|--|
|           |  |
|           |  |
|           |  |
| ALLE SLUE |  |

transport Department: Transport Province of KwaZulu-Natal



**REGION: ALL** 

LGKZNG48-2023-MAR

12.6 22064C2100HE00049100 - MTWALUME TO PORT SHEPSTONE

|      | FROM MTWALUME TAXI RANK, ALONG ISIPOFU ROAD TO OLD MAIN ROAD (PORT SHEPSTONE AND HIBBERDENE) LEFT INTO HIBBERDENE SPAR TAXI<br>RANK (DROP AND PICK UP) LEFT INTO PORT SHEPSTONE OLD MAIN ROAD, TURN RIGHT INTO BAISLY STREET, RIGHT INTO CONNOR STREET, LEFT<br>INTO REVNOLD STREET, LEFT INTO NELSON MANDELA AVENUE, RIGHT INTO PORT SHEPSTONE TAXI RANK.<br>OR |
|------|--|
|      | ALONG MAIN ROAD, RIGHT INTO ANGLICAN CHURCH ROAD, LEFT INTO NELSON MANDELA AVENUE, RIGHT INTO PORT SHEPSTONE TAXI RANK.<br>OR  |
|      | ALONG MARBURGH ROAD INTO INDUSTRIAL AREA, DROP AND PICK AND RETURN INTO PORT SHEPSTONE TAXI RANK ALONG THE SAME ROUTE.   |
|      | RETURN JOURNEY<br>ALONG NELSON MANDELA AVENUE RIGHT INTO REYNOLD STREET, LEFT INTO ACKEN STREET LEFT INTO DURBAN OLD MAIN ROAD TO HIBBERDENE<br>AND INTO ISIPOFU OLD MAIN ROAD TO UMZUMBE MAGESTERIAL DISTRICT COURT AT TURTON INTO MTWALUME TAXI RANK.<br>OR  |
|      | LEFT INTO ISIPOFU ROAD TO MABHELENI SHAYA MOYA TAXI RANK, DROP AND PICK UP, AND RETURN TO MTWALUME TAXI RANK.<br>OR  |
|      | OK<br>FROM MTWALUME TAXI RANK ALONG KWAHLONGWA TRIBAL AUTHORITY ROAD, RIGHT INTO PORT SHEPSTONE OLD MAIN ROAD, RIGHT INTO<br>BAISLY STREET, LEFT INTO CONNOR STREET ALONG RIGHT INTO REYNOLD STREET INTO PORT SHEPSTONE TAXI RANK AND RETURN ALONG SAME<br>ROUTE INTO REVERSE.   |
| 12.7 | 22064C22066V10049101 - MTWALUME TO UMZINTO   |
|      | FROM MTWALUME TAXI RANK ALONG ISIPOFU OLD MAIN ROAD TO UMZINTO, RIGHT INTO MTWALUME STATION, NO 79, LEFT INTO N2 FREEWAY, LEFT<br>INTO IFAFA BEACH, NO R84 (DROP AND PICK UP) AND RETURN TO N2 FREEWAY, ALONG N2, LEFT INTO PARK RYNIE AND PROCEED TO UMZINTO<br>ALONG R104 WEST, RIGHT INTO UMZINTO AND PROCEED TO UMZINTO TAXI RANK.<br>OR                     |
|      | OR<br>FROM MTWALUME TAXI RANK LEFT INTO AND ALONG UMZINTO OLD MAIN ROAD, LEFT INTO ESPERANZA MAIN ROAD TO UMZINTO, RIGHT INTO<br>UMZINTO MAIN ROAD AND PROCEED RIGHT INTO UMZINTO TAXI RANK.<br>OR   |
|      | RIGHT INTO PARK RYNIE OLD MAIN ROAD AND PROCEED TO SCOTTBURGH HOSPITAL, RIGHT TURN INTO SCOTTBURGH TAXI RANK, DROP OFF, AND PROCEED ALONG THE SAME ROUTE TO UMZINTO.   |
|      | RETURN JOURNEY:<br>ALONG MAIN ROAD, R104 FROM UMZINTO, LEFT INTO PARK RYNIE ROAD RIGHT INTO N2 FREEWAY, LEFT INTO IFAFA BEACH, R84 DROP AND RETURN<br>INTO N2 FREEWAY, LEFT INTO UMZUMBE RIGHT TURN ALONG MTWALUME WEST SIDE OF MTWALUME R79 LEFT INTO PORT SHESPTONE OLD MAIN<br>ROAD ALONG ISIPOFU ROAD, RIGHT INTO MTWALUME TAXI RANK.<br>OR                  |
|      | FROM UMZINTO TAXI RANK ALONG MAIN ROAD RIGHT TURN INTO HIBBERDENE OLD MAIN RIGHT INTO MTWALUME TAXI RANK.  |

|      | transport           Department:           Transport           Province of KwaZulu-Natal  | GAZE<br>LGKZNG48<br>REGION: A                                 | 3-2023-MAR           |  |  |
|------|--|---|----------------------|--|--|
| 1)   | Application Number: APP0151306   | 2) Gazette Number: LGKZNG48-20                                | 023-MAR              |  |  |
| 3)   | Applicant: MC NGCOBO<br>ID NO. 6704225352088<br>Association: ZAKHELE TAXI OWNERS ASSOCIATION   | 4) Applicant Address:<br>PO BOX 57376<br>UMZINTO<br>4200      |                      |  |  |
| 5)   | Existing Licence Holder: MAHLAFUNA CONTRACTORS ID NO. 2001/037232/23   | 6) Existing Licence Holder Addres<br>P O BOX 57376<br>UMZINTO | SS:                  |  |  |
|      |  | 4200  |                      |  |  |
| )    | Type of application: NORMAL TRANSFER   | 8) Operating Licence Number: LG                               | KZN1003001288        |  |  |
| )    | Vehicle Type: MINIBUS  | 10) 1 X 14 (SEATED) + 0 (STANDIN                              | G)                   |  |  |
| 1)   | Region: UGU-OGWINI   |   |                      |  |  |
| 2.1  | 22067A22067A00053166 - KENTERTON TO UMZINTO  |   |                      |  |  |
|      | FROM APPROVED TAXI RANK AT KENTERTON ALONG D595, INTO P729, PASSING THROUGH BHOBHOBAO, MPONDO AND SIJAHILI, INTO AND ALONG<br>R612 TO UMZINTO TAXI RANK.<br>FROM UMZINTO TAXI RANK RETURN TO R612, RIGHT INTO R612, AND RETURN TO KENTERTON TAXI RANK ALONG THE FORWARD ROUTE IN |   |                      |  |  |
|      | REVERSE<br>FROM APPROVED TAXI RANK IN KENTERTON D971, RIGHT INTO R612 TO UMZINTO TAXI RANK AND RETURN ALONG THE FORWARD, ROUTE IN<br>REVERSE   |   |                      |  |  |
|      | FROM APPROVED TAXI RANK AT KENTERTON ALONG D691, INTO R612 TO UMZINTO TAXI RANK AND RETURN ALONG THE, FORWARD ROUTE IN<br>REVERSE  |   |                      |  |  |
|      | FROM APPROVED TAXI RANK AT KENTERTON ALONG D307, REVERSE   | O R612 TO UMZINTO TAXI RANK AND RETURN ALONG TH               | HE, FORWARD ROUTE IN |  |  |
| 2.2  | 20018A22067A00053173 - KENTERTON TO IFAFA GATE   |   |                      |  |  |
|      | FROM APPROVED TAXI RANK AT KENTERTON ALONG D180,<br>THROUGH ENDLINI EBOVU AND ETIVENI (PICK<br>UP AND SETTING DOWN IS SUBJECT TO CONDITION 5), PRO<br>RANK, OFF LOAD, LOAD, AND RETURN ALONG THE FORWAR  | ED ALONG D336, TURN LEFT INTO R612, PROCEED TO IF.            |                      |  |  |
|      | 22067A22067A00053169 - KENTERTON TO DURBAN   |   |                      |  |  |
| 12.3 | 1  | THE ROUTES IN 1 UP TO THE R612 TO UMZINTO TAXI R              |                      |  |  |

|      |  | <b>transport</b> Department: Transport Province of KwaZulu-Natal |     | GAZETTE<br>LGKZNG48-2023-MAR<br>REGION: ALL           |
|------|--|--|-----|---|
| 1)   | Application Num  | nber: APP0151311   | 2)  | Gazette Number: LGKZNG48-2023-MAR                     |
| 3)   | Applicant: CK M<br>ID NO. 74032354<br>Association: BE  |  | 4)  | Applicant Address:<br>P.O BOX 397<br>BERVILLE<br>3350 |
| 5)   | Existing Licence<br>ID NO. NOT APP   | Holder: NOT APPLICABLE     LICABLE                               | 6)  | Existing Licence Holder Address:<br>NOT APPLICABLE    |
| 7)   | Type of applicat   | ion: NEW OPERATING LICENCE                                       | 8)  | Operating Licence Number: NOTAVAILABLE                |
| 9)   | Vehicle Type: M  | INIBUS   | 10) | 1 X 15 (SEATED) + 0 (STANDING)                        |
| 11)  | Region: UTHUK  | ELA  |     |   |
| 12.1 | 2202F72202F700047766 - MAZIZINI TO BERGVILLE<br>FROM TAXI RANK PROCEED STRAIGHT WITH P304 AND TURN RIGHT INTO D1264 AND RETURN TO P304. TURN RIGHT INTO P288 TO<br>NTSHUKANGIHLALE SCHOOL, THEN TURN RIGHT INTO P340, THEN LEFT INTO KINGSWAY AND TURN RIGHT INTO TARTHAM ROAD, TURN LEFT INTO<br>BERGVILLE TAXI RANK AND RETURN USING THE SAME ROUTE. |  |     |   |

| 2    |   | Department:<br>Transport<br><b>Province of KwaZulu-Natal</b>                         |   | GAZETTE<br>LGKZNG48-2023-MAR<br>REGION: ALL   |
|------|---|--|---|---|
| 1)   | Application Nu  | mber: APP0151314   | 2)  | Gazette Number: LGKZNG48-2023-MAR   |
| 3)   | Applicant: CB M<br>ID NO. 6402270<br>Association: BA  |  | 4)  | Applicant Address:<br>P.O BOX 16635<br>GAMALAKHE<br>4249  |
| 5)   | Existing Licenc<br>ID NO. NOT APP   | e Holder: NOT APPLICABLE<br>PLICABLE   | 6)  | Existing Licence Holder Address:<br>NOT APPLICABLE  |
| 7)   | Type of applica   | tion: NEW OPERATING LICENCE  | 8)  | Operating Licence Number: LGKZN1003001023   |
| 9)   | Vehicle Type: N   | IINIBUS  | 10)   | 1 X 15 (SEATED) + 0 (STANDING)  |
| 11)  | Region: UGU-O   | GWINI  |   |   |
| 12.1 | 2206FG2206EZ0   | 00055162 - MARGATE TO PORT EDWARD  |   |   |
|      | ROAD, PROCEE<br>EDWARD, PICK<br>THE R620 TOW  | D WITH TOLL THROUGH SOUTHBHROOM, PICK UP<br>UP AND DROPOFF AT SAN LAMEER, PROCEED ON | AND DROP OFF SO<br>THE R620 TOWARD<br>STER, PROCEED OF  | OL,TURN RIGHT ALFORD AVENUE 61 - TURN LEFT R61 TOLL<br>DUTHBROOM,PROCEED ALONG R620 TOWARDS PORT<br>DS TRAFALGAR,PICK AND DROP OFF AT TRAFALGAR PROCEED ON<br>N THE R620 PICK UP AND DROP OFF AT IZINGOLWENI TURN |
| 12.2 | 2206FG2206FK0   | 00055163 - 2. PORT EDWARD /IZINGOLWENI/BRAEI   | MER/MARGATE RO  | JTE.  |
|      | IZINGOLWENI, 1<br>ROAD- ENKOME<br>PROCEED TO B  | FURN RIGHT - GRAVEL ROAD BRAEMAR/ NZIMANE<br>ENI TOWARDS NZIMANDE, PROCEED ALONG PAS | DE ROAD, ENKONER<br>S ENTABENI SCHOO<br>PORT EDWARD PRO | ROAD, PROCEED ALONG BRAEMAR ROAD TOWARDS<br>NI STORE-DROP OFF AND PICK UP, PROCEED ALONG GRAVEL<br>DL, PROCEED SOMBISI STORE, TURN LEFT D861 TO WOZA<br>DCEED PAST TONGASI SCHOOL, TONGASI TAXI RANK,BALUNA       |
| 12.3 | 2206E02206E200055165 - 4 PORT EDWARD / X0L0 / GCILIMA ROUTE<br>PORT EDWARD TAXI RANK TOWARDS X0L0 ROUTE TRIBAL AREA, PORT EDWARD / IZINGOLWENI TAR ROAD, TURN RIGHT PENDUKA TOWARDS<br>GCILIMA AND TOWARDS MARGATE TAXI RANK PROCEED WITH GRAVEL ROAD -PENDUKA MANZAMHLOPHE GRAVEL ROAD PROCEED PASS JABULANI<br>STORE D1095 GRAVEL X0L0 SERVICE GRAVEL ROAD PROCEED ALONG TOWARDS GDILIMA, KWAMKHIZA STORE - DROP OFF AND PICK UP TURN<br>LEFT TO D1092 NKONENI, TURN AROUND AT NKONENI / TUTUKA TAXI RANK, TURN RIGHT - OKHUSHWINI GRAVEL ROAD - THOKOTHE ROAD - SERVICE<br>ROAD, DELIHLAZO TAXI RANK, TURN AROUND SAME ROUTE BACK.   |  |   |   |
| 12.4 | 2206EV2206EZ0   | 00055166 - GCILIMA TO MARGATE  |   |   |
|      | GCILIMA TAXI RANK, GCILIMA ROAD, MARGATE, SERVICE - TURN LEFT NKAMPINI - MBAMBI HIGH SCHOOL PICK UP AND DROP OFF, MQADI STOPPING<br>ZONE, TURN RIGHT D203 - BHODISA, STOP AT MHLABULUNGILE SCHOOL, THANDOKUHLE / SHAKA STORE DROP OFF AND PICK UP PROCEED ALONG<br>D203, TURN LEFT RG1 TOWARDS MARGATE, TURN LEFT AT RAMSGATE TURN OFF, TURN RIGHT AT ALFORD AVENUE, TURN LEFT IN MARINE DRIVE,<br>TURN RIGHT INTO EMOYENI TAXI RANK, RETURN OPPOSITE ROUTE BACK.   |  |   |   |
| 12.5 | 2206EZ2100CY00055167 - GCILIMA TO MARGATE TAXI RANK<br>FROM MARGATE TAXI RANK TURN LEFT IN R61 MARINE DRIVE PROCEED ON THE R61 TOWARDS RAMSGATE, USE OLD RAMSGATE ROAD - ROAD AT<br>SOUTHBROOM, TURN RIGHT INTO BUSHY VALE NO.1 PROCEED ON GRAVEL ROAD COME OUT AT BUSHY VALE NO.3 D337 - MARINA BEACH, PICK UP<br>AT GCILIMA PHATHWA HIGH SCHOOL, TURN ON THE R102MARINA BEACH, PICK AND DROP OFF ZONE AT SOUTHBROOM, TURN LEFT ON THE R102 TO<br>RAMSGATE, TAXE RAMSGATE TURN OFF ON TOLL ROAD, TURN RIGHT AT ALFORD AVENUE, TURN LEFT IN R61 MARINE DRIVE TURN RIGHT INTO<br>EMOYEN TAXI RANK.   |  |   |   |
| 12.6 | 2206EZ22067A0   | 0055168 - MVUSHINI TO MARGATE  |   |   |
|      | MVUSHINI ROUTE TURN LEFT INTO MARINE DRIVE, PROCEED STRAIGHT INTO MARINE DRIVE, TURN RIGHT INTO FASCADALE ROAD TURN RIGHT INTO<br>GRAVEL ROAD - OATSLANDS - TOWARDS GAMALAKHE, TURN RIGHT INTO D1097, TURN LEFT INTO D1091 AT BUNGANI STORE PROCEED STRAIGHT<br>INTO GRAVEL ROAD, PICK UP AND DROP OFF AT THE STAR POINTS RANK, MVUTSHINI STOP - OFF AND PICK UP, WILTON ROAD - PROCEED LEFT<br>STOP AT MBHELE STOP - PICK UP AND DROP OFF POINTS, TURN RIGHT MANKUTSHANE ROAD GRAVEL, TURN AROUND AT MANKUTSHANE RANK<br>SAME ROUTE BACK TO MARGATE.   |  |   |   |
| 12.7 | 2206FG21008S1   | 0055171 - PORT EDWARD TO PORT SHEPSTONE  |   |   |
|      | FROM TAXI RANK TURN RIGHT IN MARINE DRIVE - R61, PROCEED WITH MARINE DRIVE TOWARDS SHELLEY BEACH, MANABA PICK UP ON MARINE<br>DRIVE - GOLDEN MOON, DROP OFF IN MARINE DRIVE - UVONGO BUS STOP UVONGO - MARINE DRIVE PICK UP AND DROP OFF AT ST. MICHAEL-ON-<br>SEA PROCEED MARINE DRIVE R61 TOWARDS SHELLY BEACH, STOP AT ABRIE SPIES MARINE DRIVE AT PICK UP AND DROP OFF ZONE PROCEED<br>WITH MARINE DRIVE, STOP AND DROP OFF AT DRIVE (OLD DRIVE-IN), PROCEED WITH MARINE DRIVE-PICK UP AND DROP OFF AT OLD<br>MCDONALDS FARM, STOP AND DROP OFF AT PORT SHEPSTONE TECHNIKON PROCEED WITH THE R61 - TURN RIGHT AT QUARRY ROAD<br>INTERSECTION, TURN LEFT IN RAZELY ROAD, TURN LEFT IN CONNER STREET, TURN RIGHT IN MCARTHUR STREET, TURN RIGHT IN DENNIS<br>SHEPSTONE. TURN LEFT IN RUPER STREET ACROSS NELSON MANDELA DRIVE INTO PORT SHEPSTONE TEAXI RANK SAME ROUTE BACK. |  |   |   |
| 12.8 | 2206FG2206LS1   | 0055170 - 8. LAMONT ROUTE - MARGATE.   |   |   |
|      | PICK AND DROP   |  | ROCEED ALONG TO   | H SCHOOL PROCEED ALONG D1091 GRAVEL ROAD, DLAMINI STOP<br>DLUDIMOLA CLINIC – PICK AND DROP OFF ZONE, LAMONG BIG   |

| ð    |  | transport  |  | GAZETTE   |
|------|--|--|--|---|
| Z    |  | Transport<br>Province of KwaZulu-Natal   |  | REGION: ALL   |
| 1)   | Application Nur  | nber: APP0151315   | 2)   | Gazette Number: LGKZNG48-2023-MAR   |
| 3)   | Applicant: CB M<br>ID NO. 64022704<br>Association: BA  |  | 4)   | Applicant Address:<br>P.O BOX 16635<br>GAMALAKHE<br>4249  |
| 5)   | Existing Licenc<br>ID NO. NOT APP  | e Holder: NOT APPLICABLE<br>PLICABLE   | 6)   | Existing Licence Holder Address:<br>NOT APPLICABLE  |
| 7)   | Type of applicat   | tion: NEW OPERATING LICENCE  | 8)   | Operating Licence Number: LGKZN1003001024   |
| 9)   | Vehicle Type: M  | IINIBUS  | 10)  | 1 X 15 (SEATED) + 0 (STANDING)  |
| 11)  | Region: UGU-O  | GWINI  |  |   |
| 12.1 | 2206FG2206EZ0  | 0055162 - MARGATE TO PORT EDWARD   |  |   |
|      | ROAD, PROCEER<br>EDWARD, PICK U<br>THE R620 TOWA   | D WITH TOLL THROUGH SOUTHBHROOM,PICK UP AN<br>JP AND DROPOFF AT SAN LAMEER,PROCEED ON TH   | D DROP OFF SO<br>E R620 TOWARI<br>R,PROCEED OI                                   | OL,TURN RIGHT ALFORD AVENUE 61 - TURN LEFT R61 TOLL<br>DUTHBROOM,PROCEED ALONG R620 TOWARDS PORT<br>DS TRAFALGAR,PICK AND DROP OFF AT TRAFALGAR PROCEED ON<br>N THE R620 PICK UP AND DROP OFF AT IZINGOLWENI TURN   |
| 12.2 | 2206FG2206FK0  | 0055163 - 2. PORT EDWARD /IZINGOLWENI/BRAEMER  | MARGATE RO   | JTE.  |
|      | FROM BRAEMAR ROAD, IZINGOLWENI, PORT EDWARD, TURN LEFT INTO BRAEMAR ROAD, PROCEED ALONG BRAEMAR ROAD TOWARDS<br>IZINGOLWENI, TURN RIGHT - GRAVEL ROAD BRAEMAR' NZIMANDE ROAD, ENKONENI STORE-DROP OFF AND PICK UP, PROCEED ALONG GRAVEL<br>ROAD- ENKOMENI TOWARDS NZIMANDE, PROCEED ALONG PASS ENTABENI SCHOOL, PROCEED SOMBISI STORE, TURN LEFT D861 TO WOZA<br>PROCEED TO BAMBULA TAXI RANK TONGAAT ROAD TOWARDS PORT EDWARD PROCEED PAST TONGASI SCHOOL, TONGASI TAXI RANK,BALUNA<br>ROAD TURN RIGHT TOWARDS PORT EDWARD TAXI RANK SAME ROUTE BACK.   |  |  |   |
| 12.3 | 2206EC2206EZ0055165 - 4 PORT EDWARD / X0LO / GCILIMA ROUTE<br>PORT EDWARD TAXI RANK TOWARDS XOLO ROUTE TRIBAL AREA, PORT EDWARD / IZINGOLWENI TAR ROAD, TURN RIGHT PENDUKA TOWARDS<br>GCILIMA AND TOWARDS MARGATE TAXI RANK PROCEED WITH GRAVEL ROAD -PENDUKA MANZAMHLOPHE GRAVEL ROAD PROCEED PASS JABULANI<br>STORE D1095 GRAVEL X0LO SERVICE GRAVEL ROAD PROCEED ALONG TOWARDS GDILIMA, KWAMKHIZA STORE - DROP OFF AND PICK UP TURN<br>LEFT TO D1092 NKONENI, TURN AROUND AT NKONENI / TUTUKA TAXI RANK, TURN RIGHT - OKHUSHWINI GRAVEL ROAD - THOKOTHE ROAD - SERVICE<br>ROAD, DELIHLAZO TAXI RANK, TURN AROUND SAME ROUTE BACK. |  |  |   |
| 12.4 | 2206EV2206EZ0  | 0055166 - GCILIMA TO MARGATE   |  |   |
|      | GCILIMA TAXI RANK, GCILIMA ROAD, MARGATE, SERVICE - TURN LEFT NKAMPINI - MBAMBI HIGH SCHOOL PICK UP AND DROP OFF, MQADI STOPPING<br>ZONE, TURN RIGHT D203 - BHODISA, STOP AT MHLABULUNGILE SCHOOL, THANDOKUHLE / SHAKA STORE DROP OFF AND PICK UP PROCEED ALONG<br>D203, TURN LEFT R61 TOWARDS MARGATE, TURN LEFT AT RAMSGATE TURN OFF, TURN RIGHT AT ALFORD AVENUE, TURN LEFT IN MARINE DRIVE,<br>TURN RIGHT INTO EMOYENI TAXI RANK, RETURN OPOSITE ROUTE BACK.   |  |  |   |
| 12.5 | 2206EZ2100CY00055167 - GCILIMA TO MARGATE TAXI RANK<br>FROM MARGATE TAXI RANK TURN LEFT IN R61 MARINE DRIVE PROCEED ON THE R61 TOWARDS RAMSGATE, USE OLD RAMSGATE ROAD - ROAD AT<br>SOUTHBROOM, TURN RIGHT INTO BUSHY VALE NO.1 PROCEED ON GRAVEL ROAD COME OUT AT BUSHY VALE NO.3 D337 - MARINA BEACH, PICK UP<br>AT GCILIMA PHATHWA HIGH SCHOOL, TURN ON THE R102MARINA BEACH, PICK AND DROP OFF ZONE AT SOUTHBROOM, TURN LEFT ON THE R102 TO<br>RAMSGATE, TAKE RAMSGATE TURN OFF ON TOLL ROAD, TURN RIGHT AT ALFORD AVENUE, TURN LEFT IN R61 MARINE DRIVE TURN RIGHT INTO<br>EMOYENI TAXI RANK.                                   |  |  |   |
| 12.6 | 2206EZ22067A0  | 0055168 - MVUSHINI TO MARGATE  |  |   |
|      | GRAVEL ROAD<br>INTO GRAVEL R<br>STOP AT MBHEI  | - OATSLANDS - TOWARDS GAMALAKHE, TURN RIGHT<br>COAD, PICK UP AND DROP OFF AT THE STAR POINTS   | INTO D1097,TL<br>RANK, MVUTSH  | INE DRIVE , TURN RIGHT INTO FASCADALE ROAD TURN RIGHT INTO<br>IRN LEFT INTO D1091 AT BUNGANI STORE PROCEED STRAIGHT<br>IINI STOP - OFF AND PICK UP, WILTON ROAD - PROCEED LEFT<br>IANE ROAD GRAVEL ,TURN AROUND AT MANKUTSHANE RANK   |
| 12.7 | 2206FG21008S1  | 0055171 - PORT EDWARD TO PORT SHEPSTONE  |  |   |
|      | DRIVE - GOLDEI<br>SEA PROCEED<br>WITH MARINE D<br>MCDONALDS FA<br>INTERSECTION   | N MOON, DROP OFF IN MARINE DRIVE - UVONGO BU<br>MARINE DRIVE R61 TOWARDS SHELLY BEACH, STOP<br>RIVE, STOP AND PICK UP IN MARINE DRIVE (OLD DRI<br>RRM, STOP AND DROP OFF AT PORT SHEPSTONE TE<br>T URN LEFT IN BAZELY ROAD, TURN LEFT IN CONNE | S STOP UVONG<br>AT ABRIE SPIE<br>IVE-IN), PROCE<br>CHNIKON PROC<br>R STREET, TUR | IVE TOWARDS SHELLEY BEACH, MANABA PICK UP ON MARINE<br>O - MARINE DRIVE PICK UP AND DROP OFF AT ST. MICHAEL-ON-<br>S MARINE DRIVE AT PICK UP AND DROP OFF ZONE PROCEED<br>ED WITH MARINE DRIVE-PICK UP AND DROP OFF AT OLD<br>ZEED WITH THE R61 - TURN RIGHT AT QUARRY ROAD<br>IN RIGHT IN MCARTHUR STREET, TURN RIGHT IN DENNIS<br>O PORT SHEPSTONE TAXI RANK SAME ROUTE BACK. |
| 12.8 | 2206FG2206LS1  | 0055170 - 8. LAMONT ROUTE - MARGATE.   |  |   |
|      | PICK AND DROP<br>STOP - STOP OF  | OFF,MTHOMBOTHI SCHOOL STOPPING ZONE PROC<br>FF AND PICK UP - DIP TANK, TURN OFF TO SERVICE F   | EED ALONG TO<br>ROAD NQMWEN  | H SCHOOL PROCEED ALONG D1091 GRAVEL ROAD, DLAMINI STOP<br>) LUDIMOLA CLINIC – PICK AND DROP OFF ZONE, LAMONG BIG<br>IABALA, TURN RIGHT TOWARDS SUNDUZA ROAD PROCEED<br>IK USE THE SAME ROUTE BACK TO MARGATE TAXI RANK AND  |

|      |  | <b>transport</b> Department: Transport Province of KwaZulu-Natal  |           | <b>GAZETTE</b><br>LGKZNG48-2023-MAR<br>REGION: ALL   |
|------|--|---|-----------|--|
| 1)   | Application Nur  | nber: APP0151316  | 2)        | Gazette Number: LGKZNG48-2023-MAR  |
| 3)   | Applicant: BD N<br>ID NO. 67120856<br>Association: MF  |   | 4)        | Applicant Address:<br>B1082 QANDA ROAD<br>HAMMARSDALE<br>3700  |
| 5)   | Existing Licence<br>ID NO. 52051107  | e Holder: N.J MASIKANE<br>196086  | 6)        | Existing Licence Holder Address:<br>D1409 BHEKINDUNA ROAD<br>UNIT 4<br>MPUMALANGA T/SHIP<br>HAMMARSDALE<br>3700        |
| 7)   | Type of applicat   | tion: NORMAL TRANSFER   | 8)        | Operating Licence Number: LGKZN1503002821  |
| 9)   | Vehicle Type: M  | IINIBUS   | 10)       | 1 X 15 (SEATED) + 0 (STANDING)   |
| 11)  | Region: DURBA  | N WEST  |           |  |
| 12.1 | 22065P22065F10   | 0052033 - MPUMALANGA – CAMPERDOWN.  |           |  |
|      | ROUTE: P385, N   |   |           | AXI RANK – ADJACENT TO CAMPERDOWN STATION (KPC 0021).  |
|      | OUTBOUND: FROM CAMPERDOWN TAXI RANK – ADJACENT TO CAMPERDOWN STATION (KPC0021)<br>ROUTE: VR PLANK SQUARE, SHEPSTONE, BISHOP, P418, N3, P385 TO MPUMALANGA. |   |           |  |
| 12.2 | 22065K22065K00   | 0052050 - CHARTER SERVICE.  |           |  |
|      | FROM MPUMAL  | ANGA TAXI RANK TO POINT WITHIN THE PROVINCE OF KZ   | N ONLY.N  | O PICKING UP OR SETTING DOWN OF PASSENGERS EN ROUTE.   |
| 12.3 | 22065P22068T10   | 0052032 - MPUMALANGA - PIETERMARITZBURG (VIA CHUR   | RCH STREE | ET).   |
|      |  | /I MPUMALANGA, P385, N3, N3/P338 (UMLAAS ROAD) INTE<br>IKWANA (EAST), BOOM STREET TO BOOM / RETIEF TAXI T |           | N3, MARKET ROAD INTERCHANGE, N3, BHAMBATHA (GREYTOWN),<br>(KPC0013).   |
|      |  | OM BOOM / TAXI TERMINAL (KPC0013), BOOM STREET, M<br>HANGE, N3, P385.                                     | ASUKWAN   | A STREET (EAST), ECHO ROAD, ORTHMANN, N3, N3/P338 (UMLAAS  |
|      | ALTERNATIVE -  | INBOUND   |           |  |
|      |  |   |           | IK KPX0021, VR PLANK SQUARE, SHEPSTONE, BISHOP, P418, N3 /<br>IBATHA (GREYTOWN), CHURCH STREET, MASUKWANA (EAST),      |
|      | (B) P385, N3, P4<br>P338 (UMLAAS F   |   |           | IK KPX 0021), VR PLANK SQUARE, SHEPSTONE, BISHOP, P418, N3 /<br>TAGE, CHATTERTON, BOSHOFF, BOOM STREET, RETIEF STREET, |
|      | ALTERNATIVE -  | OUTBOUND,   |           |  |
|      |  | ET, MASUKWANA (EAST), ECHO, ORTHMANN, N3, N3 / P33<br>STONE, BISHOP, P418, N3, P385.                      | 8 (UMLAA  | S ROAD) INTERCHANGE, P418, CHURCH STREET, VR PLANK   |
|      |  | TROAD, OFF-RAMP TO MARKET ROAD, ON-RAMP, ONLY C<br>LONG THIS SECTION OF THE ROUTE IS NOT PERMITTED.       |           | IG OF PASSENGERS IS PERMITTED. THE LOADING OF  |

|      |   | <b>transport</b> Department: Transport Province of KwaZulu-Natal   |                | GAZETTE<br>LGKZNG48-2023-MAR<br>REGION: ALL  |
|------|---|--|----------------|--|
| 1)   | Application Nun   | nber: APP0151325   | 2)             | Gazette Number: LGKZNG48-2023-MAR  |
| 3)   | Applicant: LS N<br>ID NO. 81041754<br>Association: TU   |  | 4)             | Applicant Address:<br>P.O BOX 7202<br>TUGELA FERRY<br>3010   |
| 5)   | Existing Licence<br>ID NO. NOT APP  | e <b>Holder:</b> NOT APPLICABLE<br>°LICABLE  | 6)             | Existing Licence Holder Address:<br>NOT APPLICABLE   |
| 7)   | Type of applicat  | tion: NEW OPERATING LICENCE  | 8)             | Operating Licence Number: NOTAVAILABLE   |
| 9)   | Vehicle Type: M   |  | 10)            | 1 X 15 (SEATED) + 0 (STANDING)   |
| 11)  | Region: UMZIN   | /ATHI  |                |  |
| 12.1 | MBANGWENI, O<br>WITH RETIEF, T  | PHATE, OPHATE, THEN TURN LEFT WITH P73 TO R74  | , THEN TURN RI | -KOPI, THEN KWAKOPI TURN RIGHT WITH P128 PASS<br>GHT WITH R74 STRAIGHT TO RETIEF STREET, THEN TURN LEFT<br>REET TO WEENEN TAXI RANK DROP OFF AND RETURN BACK |
| 12.2 | STATION, CARR   |  | OBOTS, TURN LE | R33 PASS CWAKA, PASS POMEROY, PASS HELPMEKAAR POLICE<br>EFT INTO WILSON STREET, TURN WITH VICTORIA STREET, THEN<br>TH PASSENGERS USING THE SAME ROUTE.       |
| 12.3 |   |  |                | R33, TURN RIGHT INTO P1272 PASS SIVIVANENI PICK AND DROP,<br>I DROP OFF AND PICK UP AND RETURN USING THE SAME ROUTE  |
| 12.4 |   |  |                | OSPITAL, PASS NGIDI PICK UP AND DROP OFF PASS CWAKA THEN<br>ENI AND RETURN WITH THE PASSENGERS USING THE SAME  |
| 12.5 | FROM APPROVE  | 0052777 - TUGELA FERRY TO PIETERMARITZBURG<br>ED TAXI RANK IN TUGELA FERRY INTO R33 PASS GRI<br>3URG TAXI RANK, RETURN ALONG FORWARD ROUTE |                | NEW HANOVER INTO OLD GREYTOWN ROAD INTO  |
| 12.6 | FROM APPROVE  |  |                | STLE PASS VOLKSRUST, STANDERTON PASS BALFOUR INTO<br>ND RETURN ALONG THE FORWARD ROUTE IN RESERVE.   |
| 12.7 |   | 0052780 - TUGELA FERRY TO GREYTOWN<br>ED TAXI RANK IN TUGELA FERRY INTO R33 ROADS, P   | PASS KEATES DF | RIFT - INTO GREYTOWN TAXI RANK RETURN ALONG THE SAME   |
| 12.8 | 8 2202DH2202DH00052781 - TUGELA FERRY TO POMEROY<br>FROM APPROVED TAXI RANK IN TUGELA FERRY INTO R33 AND PROCEED TO POMEROY TAXI RANK, RETURN ALONG THE SAME ROUTE. |  |                |  |
| 12.9 | FROM APPROVE  |  |                | NEW HANOVER INTO OLD GREYTOWN ROAD INTO N3 DROP OFF<br>ND LOAD PASSENGERS, RETURN ALONG THE FORWARD ROUTE  |

|          | transport<br>Department:<br>Transport<br>Province of KwaZulu-Natal   |             | <b>GAZETTE</b><br>LGKZNG48-2023-MAR<br>REGION: ALL                                  |
|----------|--|-------------|---|
| 1)       | Application Number: APP0151328   | 2)          | Gazette Number: LGKZNG48-2023-MAR   |
| 3)       | Applicant: MBP DLONGOLO<br>ID NO. 8907075479087<br>Association: ZAMOKUHLE TAXI ASSOCIATION (PAULPIETERS)   | 4)          | Applicant Address:<br>P.O BOX 85<br>PAULPIETERSBURG<br>3180                         |
| 5)       | Existing Licence Holder: MP DLONGOLO<br>ID NO. 7610045796082   | 6)          | Existing Licence Holder Address:<br>PO BOX 717<br>PAULPIETERSBURG<br>KWAZULU- NATAL |
| 7)       | Type of application: NORMAL TRANSFER   | 8)          | 3180 Operating Licence Number: LGKZN0303001538                                      |
| 7)<br>9) | Vehicle Type: MINIBUS  | 8)<br>10)   | 1 X 15 (SEATED) + 0 (STANDING)  |
| 11)      | Region: UTHUKELA   | 10)         |   |
| 12.1     | 2100GN2100F510052999 - FROM PAULPIETTERSBURG TO NEWCASTLE<br>FROM PAULPIETTERSBURG TAXI RANK AT KRUGER STREET, TURN RI<br>STREET, JOIN R33, STRAIGHT ON WITH R33, TURN RIGHT TO R34, PASS<br>PASSENGERS, STRAIGHT WITH VOORTREKKER STREET, TURN LEFT V<br>NEWCASTLE TAXI RANK, DROP AND PICK PASSENGERS. | S OSIZWENI, | AND DROP PASSENGERS, PASS MADADENI AND DROP   |

|      |   | <b>transport</b><br>Department:<br>Transport<br><b>Province of KwaZulu-Natal</b>   |  | GAZETTE<br>LGKZNG48-2023-MAR<br>REGION: ALL   |
|------|---|--|--|---|
| 1)   | Application Nun   | nber: APP0151329   | 2)   | Gazette Number: LGKZNG48-2023-MAR   |
| 3)   | Applicant: ZJ M<br>ID NO. 65051653<br>Association: NC   | 354087   | 4)   | Applicant Address:<br>P.O BOX 20535<br>QINABOUT<br>GAMALAKHE<br>4249  |
| 5)   | Existing Licence<br>ID NO. NOT APP  | B Holder: NOT APPLICABLE<br>LICABLE  | 6)   | Existing Licence Holder Address:<br>NOT APPLICABLE  |
| 7)   | Type of applicat  | ion: NEW OPERATING LICENCE   | 8)   | Operating Licence Number: NOTAVAILABLE  |
| 9)   | Vehicle Type: M   | INIBUS   | 10)  | 1 X 15 (SEATED) + 0 (STANDING)  |
| 11)  | Region: UGU-O   | GWINI  |  |   |
| 12.1 | EMTHINI, SIBEK<br>STARTING POIN<br>DOWN THE ROAD<br>JUNCTION AT TI<br>SAME ROAD UN<br>BACK USING TH<br>SHOPPING CEN<br>KWANDO HADEI<br>ROAD AND AND<br>SHOPPING CEN<br>LISAKHANYA CE<br>ROAD AND RIGF<br>CONTINUE STRA<br>THEN I PROCEE<br>SBONGILE DUBE<br>ON SBONGILE DUBE<br>ON SBONGILE DU<br>ROAD AND STOI<br>EDU HOUSE TO<br>LMINATHI MKHIZ<br>07:45.<br>IN THE AFTERMO | D TO PICK UP SNOVUYO MTHANTATHO AND ZIYAND,<br>IEMBALIHLE AND TURN LEFT AND I PROCEED TILL I F<br>I I REACH THE LIGHTHOUSE CHURCH AND PICK UP<br>E SAME ROUTE TO EMTHINI, RIGHT BEFORE REACH<br>ITER AND PICK UP SANDISO NKOMO, I THEN PROCEE<br>3E AND NCALI, THEN I TURN BACK AND TURN LEFT B<br>P AT THE BUS STOP AND PICK UP KONKE VEZI AND S<br>TER AND TURN LEFT AT THE BUS STOP AND CONTIN<br>LE AND ANE GUMEDE, FROM THERE I TURN BACK AN<br>TBEFORE REACHING BOXER BUILD, I PICK UP PHIL/<br>AIGHT ON RAY NKONYENI ROAD AND STOP AT SITHE<br>D ON RAY NKONYENI ROAD AND TURN RIGHT TO WA<br>E ROAD AND I STOP AT ENSIMBINI PRIMARY SCHOOL<br>UBE ROAD AND ISTOP AT ENSIMBINI PRIMARY SCHOOL<br>UBE ROAD AND ISTOP AT ENSIMBINI PRIMARY SCHOOL<br>UBE ROAD AND ISTOP SIGN ANG<br>D ANF SUNGAWO JULA, SNOKUBONGA CELE, AI<br>'E, KONKE VEZI, SPHOKUHLE SOSIBO, PHILASANDE 1<br>'E, KONKE VEZI, SPHOKUHLE SOSIBO, PHILASANDE 1 | A GCABA AND :<br>REACH JERUS/<br>S NOKUBONG,<br>NG THE MAIN F<br>D DOWN THAT<br>Y THE EMMANI,<br>SPHOKUHLE SC<br>UE TO JEHOVA<br>ND TURN LEFT<br>SANDE MSELE<br>MBINKOSI J.P.<br>LITER SISULU F<br>D PROCEED UP<br>D PROCEED UP<br>ORD DTURI<br>LWANDE GUME<br>MSELEKU AND | HOSETHU MTHEMBU, AS I GO OUT THE GATE I TURN RIGHT GOING<br>THEN I PROCEED UP THE SAME ROAD UNTIL I REACH A T-<br>NLEM CHURCH AND PICK UP KUNGAWO JULA, I PROCEED ON THE<br>A CELE AND ALWANDE GUMEDE. THEN I MAKE A U-TURN AND GO<br>ROAD, I TURN LEFT AT COIN TUCK SHOP AND STOP OPPOSITE API<br>ROAD TO GAMALAKHE LVLUSALLAH AND TURN LEFT AND PICK UP<br>JEL TRADING CENTER AND TURN RIGHT TO ENTER THE MAIN<br>SIBO, AND I PROCEED ON RAY NKONYENI ROAD PASSING API<br>HYS WITNESS CHURCH AND PICK UP LIMIATHI MKHIZE,<br>AND ENTER RAY NKONYENI ROAD, THEN I PROCEED UP THE<br>SKU, THEN I PROCEED AND REACH THE TRAFFIC CIRCLE AND<br>SCHOOL TO DROP OFF: SANDISO NKOMO<br>ROAD AND PROCEED UP THE ROAD AND TURN RIGHT AT TO<br>SNOVUYO MTHANTATO AND ZIYANDA GCABA, I THEN TURN BACK<br>WALTER SISULU ROAD AND TURN LEFT ONTO NELSON MANDELA<br>N RIGHT ONTO MASIMULA ROAD AND STOP AT MICKEY MOUSE<br>DE, KWANDO HADEBE, ANESIPHO GUMEDE, BAYANDA KHAWULA,<br>SIPHOSETHU MTHEMBU. THE VEHICLE FINISHES DROP OFF AT<br>EDU HOUSE AND PROCEED TO ENSIMBINI PRIMARY SCHOOL. |

|      |   | <b>transport</b> Department: Transport Province of KwaZulu-Natal |                 | GAZETTE<br>LGKZNG48-2023-MAR<br>REGION: ALL   |
|------|---|--|-----------------|---|
| 1)   | Application Nur                                       | nber: APP0151335   | 2)              | Gazette Number: LGKZNG48-2023-MAR   |
| 3)   | Applicant: SR K<br>ID NO. 74030555<br>Association: M/ |  | 4)              | Applicant Address:<br>PO BOX 16191<br>PORT SHEPSTONE<br>4240  |
| 5)   | Existing Licenc<br>ID NO. NOT APP                     | e Holder: NOT APPLICABLE<br>PLICABLE                             | 6)              | Existing Licence Holder Address:<br>NOT APPLICABLE  |
| 7)   | Type of applica                                       | tion: NEW OPERATING LICENCE                                      | 8)              | Operating Licence Number: NOTAVAILABLE  |
| 9)   | Vehicle Type: N                                       | IINIBUS  | 10)             | 1 X 15 (SEATED) + 0 (STANDING)  |
| 11)  | Region: UGU-O   | GWINI  |                 |   |
| 12.1 | FROM MADLALA<br>STORE, KWAHU                          |  | LVILLE, SUNWICH | COURT, DENVE ZOAR, IDOMBA, DEH'S TUCK SHOP, EMOYENI<br>H PORT, ANERLEY, SEA PARK UMTENTWENI GOLF COURSE, INTO<br>LONG FORWARD ROUTE IN RESERVE. |
| 12.2 | FROM KWAMAD<br>INTO P198 OFF                          |  | D PROCEED ALC   | SCHOOL,KWAMABHEJE,NTIWA,GWABABENI,ESIKHALENI INTO D365<br>NG P464 INTO MANDELA DRIVE DIRECT TO PORT SHEPSTONE<br>C.                             |

|      | transport           Department:           Transport           Province of KwaZulu-Natal   |                | GAZETTE<br>LGKZNG48-2023-MAR<br>REGION: ALL                  |
|------|---|----------------|--|
| 1)   | Application Number: APP0151336  | 2)             | Gazette Number: LGKZNG48-2023-MAR                            |
| 3)   | Applicant: SR KHUMALO<br>ID NO. 7403055534084<br>Association: MADLALA TAXI OWNERS ASSOCIATION   | 4)             | Applicant Address:<br>PO BOX 16191<br>PORT SHEPSTONE<br>4240 |
| 5)   | Existing Licence Holder: NOT APPLICABLE<br>ID NO. NOT APPLICABLE  | 6)             | Existing Licence Holder Address:<br>NOT APPLICABLE           |
| 7)   | Type of application: NEW OPERATING LICENCE  | 8)             | Operating Licence Number: NOTAVAILABLE                       |
| 9)   | Vehicle Type: MINIBUS   | 10)            | 1 X 15 (SEATED) + 0 (STANDING)                               |
| 11)  | Region: UGU-OGWINI  |                |  |
| 12.1 | 22067A22067A00052281 - MADLALA TO PORT SHEPSTONE<br>FROM MADLALA TAXI RANK, INTO D686, PASS KWAMHLAHLANE, MA<br>STORE, KWAHULLEY AND JOKO, INTO P344 INTO N2 AND PASS MEI<br>RYDER STREET AND PROCEED INTO PORT SHEPSTONE. OFFLOAD      | VILLE, SUNWICH | H PORT, ANERLEY, SEA PARK UMTENTWENI GOLF COURSE, INTO       |
| 12.2 | 220BGM22067A00193646 - KWAMADLALA TO PORT SHEPSTONE<br>FROM KWAMADLALA TAXI RANK TO D940 PICKING UP: ST SOLANUS<br>INTO P198 OFFLOAD ,AND PICK UP LOUISIANA,BASTONEDRIFT ANI<br>TAXI RANK OFF LOAD AND RETURN,PICKING UP BACK TO KWAMAD | D PROCEED ALC  |  |

|      |   | <b>transport</b> Department: Transport Province of KwaZulu-Natal |                | GAZETTE<br>LGKZNG48-2023-MAR<br>REGION: ALL   |
|------|---|--|----------------|---|
| 1)   | Application Nun                                       | nber: APP0151341   | 2)             | Gazette Number: LGKZNG48-2023-MAR   |
| 3)   | Applicant: SR K<br>ID NO. 74030555<br>Association: MA |  | 4)             | Applicant Address:<br>PO BOX 16191<br>PORT SHEPSTONE<br>4240  |
| 5)   | Existing Licence<br>ID NO. NOT APP                    | 9 Holder: NOT APPLICABLE<br>2LICABLE                             | 6)             | Existing Licence Holder Address:<br>NOT APPLICABLE  |
| 7)   | Type of applicat                                      | ion: NEW OPERATING LICENCE                                       | 8)             | Operating Licence Number: NOTAVAILABLE  |
| 9)   | Vehicle Type: M                                       | INIBUS   | 10)            | 1 X 15 (SEATED) + 0 (STANDING)  |
| 11)  | Region: UGU-O   | GWINI  |                |   |
| 12.1 | FROM MADLALA<br>STORE, KWAHU                          |  | VILLE, SUNWICH | COURT, DENVE ZOAR, IDOMBA, DEH'S TUCK SHOP, EMOYENI<br>H PORT, ANERLEY, SEA PARK UMTENTWENI GOLF COURSE, INTO<br>LONG FORWARD ROUTE IN RESERVE. |
| 12.2 | FROM KWAMAD<br>INTO P198 OFFI                         |  | PROCEED ALO    | SCHOOL,KWAMABHEJE,NTIWA,GWABABENI,ESIKHALENI INTO D365<br>NG P464 INTO MANDELA DRIVE DIRECT TO PORT SHEPSTONE<br>K.                             |

|      | transport<br>Department:<br>Transport<br>Province of KwaZulu-Natal   |   | GAZETTE<br>LGKZNG48-2023-MAR<br>REGION: ALL  |
|------|--|---|--|
| 1)   | Application Number: APP0151343   | 2)  | Gazette Number: LGKZNG48-2023-MAR  |
| 3)   | Applicant: JS MTHEMBU<br>ID NO. 8409205451086<br>Association: MNYANDU ISIPINGO TAXI ASSOCIATION  | 4)  | Applicant Address:<br>B 1122 FOLWENI<br>UMBUMBULU<br>DURBAN  |
| 5)   | Existing Licence Holder: NOT APPLICABLE<br>ID NO. NOT APPLICABLE   | 6)  | 4105<br>Existing Licence Holder Address:<br>NOT APPLICABLE   |
| 7)   | Type of application: NEW OPERATING LICENCE   | 8)  | Operating Licence Number: NOTAVAILABLE   |
| 9)   | Vehicle Type: MINIBUS  | 10)   | 1 X 13 (SEATED) + 0 (STANDING)   |
| 11)  | Region: NINGIZMU 2   |   |  |
| 12.1 | 2209WC2209WC00052219 - KWA MNYANDU TO ISIPINGO<br>FROM KWA MNYANDU STATION PROCEED ALONG UNNAMED ROAD PRO<br>LEFT. TURN LEFT TO MANGO CLOSE. PASS SOLO WEST TO THE RIGHT.<br>PASS MASITHOLE CLOSE ON THE RIGHT, PASS 2ND BANANA ROAD ON<br>UMDLEBE JOINS WITH BANANA ROAD, DRIVE BACK ON UMDLEBE ROAD<br>RIGHT INTO ROAD 1703, PASS THE STATION LOADING ALL STOPS, PASS<br>ON THE RIGHT. PASS ROAD 1717 ON THE LEFT, PASS ROAD 1741 ON TH<br>INTO ROAD 1720, PASS ROAD 1702, PASS ROAD 1708 ON THE LEFT, PASS<br>DURBAN. PASS MANGOSUTHU TECHNIKON ON THE RIGHT, PASS IST A<br>KWA MOLADLA TURN RIGHT INTO PRINCE MCWAYUENI DRIVE TO ISIPIN<br>GARAGE ON THE LEFT. TAKE LAST LOADING POINT AT MALANDENI TUR<br>RIGHT TO OLD MAIN ROAD, PASS PILGRIM RAILWAY STATION (MAY OFF<br>ON THE RIGH, TURN RIGHT INTO ALEXANDER AVENUE NEXT TO PICK N<br>CENTER, TURN LEFT AFTER REDBRO CENTER. ENTER THE RANK NEXT | PASS FERN<br>THE RIGHT '<br>) TO THE ST.<br>S ROAD 1720<br>RIGHT (OA:<br>SS ROAD 17<br>ND 2ND ROI<br>NGO NEXT T<br>RN ?OFF AFT<br>ELOAD), PAS<br>WIN AND OI | I CRESCENT ON THE LEFT, PASS BANANA ROAD ON THE RIGHT,<br>WHERE IT JOINS UMDLEBE ROAD AGAIN, TURN RIGHT WHERE<br>ATION (KWA MNYANDU), TURN RIGHT TO MANGO CLOSE, TURN<br>0 ON THE LEFT. PASS ROAD 1729 ON THE RIGHT, PASS ROAD 1731<br>FFICE STOP) PASS ROAD 1726 ON THE RIGHT, PASS ROAD 1731<br>SA STOP) LOADING. PASS ROAD 1706 ON THE LEFT, TURN LEFT<br>04 ON THE LEFT. RIGHT INTO MANGOSUTHU HIGHWAY TOWARDS<br>BOTS AND LOADING ZONE AT LEFT, AFTER THIRD ROBOTS AT<br>0 UMLA2I COURT, PASS SAPS ON THE LEFT, TASS ENGEN<br>TER PASSING JEENA SHOPPING CENTRE ON THE RIGHT, TURN<br>S ROBOTS ACROSS PROSPECTON ROAD, PASS METRO POLICE<br>FFLOAD, TURN RIGHT TO THOMAS AVENUE BEFORE REDBRO |
| 12.2 | 2209WC2209WC00052220 - ISIPINGO TO KWA MNYANDU<br>RETURN ROUTE<br>LEFT INTO THOMAS AVENUE TOWARDS INWADI ROAD. TURN RIGHT ON<br>THE LEFT. CROSS THE ROBOTS STRAIGHT LEAVING PROSPECTON ROA<br>OF OLD MAIN ROAD OPPOSITE GLEBE STADIUM. PASS JEENA SHOPPIN<br>MALANDENI TURN OFF PASS ENGEN GARAGE PROCEDING TOWARDS I<br>RIGHT OFFLOADING AT ALL THESE POINTS. LEFT TO. MANGOSUTHU HI<br>TECHNIKON ON THE LEFT AND TURN LEFT INTO ROAD 1702, PASS TOW<br>ROAD 1703, PASS GASA RANK OFFICE AND LONDOLO. STOPS, OFFLOAT<br>LEFT TO MANGO CLOSE. TURN LEFT TO UMDLEBE (OFFLOADING) TILL   | I INWADI RO<br>AD ON THE F<br>IG CENTER (<br>SAPS PASS<br>GHWAY, TUF<br>/ LEFT GATE<br>DING. OFFL(  | AD. TURN LEFT INTO OLD MAIN ROAD. PASS METRO POLICE ON<br>RIGHT. TURN LEFT INTO PRINCE MCWAYIZENI DRIVE AT THE END<br>DN THE LEFT ACROSS ROBOTS. START OFFLOADING AT<br>UMLAZI TECHNICAL ON THE LEFT. PASS UMLAZI COURT ON THE<br>RN LEFT TO COM. TECH ON THE LEFT, PASS MANGOSUTHU<br>S ON THE MANGOSUTHU TECHNIKON AND TURN RIGHT TO THE<br>DAD AT KWA MNYANDU STATION. PROCEED ON ROAD AND TURN   |

|          |                                    | transport<br>Department:<br>Transport<br>Province of KwaZulu-Natal                  |                  | <b>GAZETTE</b><br>LGKZNG48-2023-MAR<br>REGION: ALL  |
|----------|------------------------------------|---|------------------|---|
|          |                                    |   |                  |   |
| 1)<br>3) | Applicant: LN D<br>ID NO. 72011555 |   | 2)<br>4)         | Gazette Number: LGKZNG48-2023-MAR<br>Applicant Address:<br>P.O BOX 35992<br>UMZINTO<br>4200   |
| 5)       | Existing Licence<br>ID NO. NOT APF | Holder: NOT APPLICABLE<br>LICABLE   | 6)               | Existing Licence Holder Address:<br>NOT APPLICABLE  |
| 7)       | Type of applicat                   | ion: NEW OPERATING LICENCE  | 8)               | Operating Licence Number: NOTAVAILABLE  |
| 9)       | Vehicle Type: M                    | INIBUS  | 10)              | 1 X 15 (SEATED) + 0 (STANDING)  |
| 11)      | Region: UGU-O                      | GWINI   |                  |   |
| 12.1     | 22066V2206LS10                     | 0056319 - UMZINTO TO QOLOQOLO   |                  |   |
|          | FROM APPROVE                       | ED TAXI RANK LOAD AND PROCEED WITH P197 AN  | ND PROCEED WITH  | P75 TO QOLOQOLO LOCATION.   |
| 12.2     | 22067A2206LS10                     | 0056323 - PORT SHEPSTONE TO QOLOQOLO  |                  |   |
|          | FROM APPROVE                       | ED TAXI RANK LOAD AND PROCEED WITH R102 P   | ROCEED SPOFU R   | DAD TO LELLAS DRIFT 5 TO QOLOQOLO LOCATION.   |
| 12.3     | 2206LS22066V10                     | 0056333 - NOMOYI TO UMZINTO   |                  |   |
|          | FROM APPROVE                       | ED TAXI RANK LOAD AND PROCEED WITH D955 TO  | D LELLOS DRIFT 5 | PROCEED WITH D955 TO HELLOS TO UMZINTO TAXI RANK.   |
| 12.4     | 2206LS2206LS00                     | 056318 - EMADUNGENI TO DURBAN.  |                  |   |
|          | TAXI RANK DRO                      | P OFF ONLY PROCEED WITH P22 PROCEED WITH<br>JGH JOYNER ROAD PROCEED WITH M35 DROP C | P23 ROAD VIA SO  | TH ROAD P75 PICK UP PROCEED WITH ROAD P197 VIA UMZINTO<br>OTBURGH DROP OFF ONLY PROCEED WITH N2 FREEWAY VIA<br>D WITH M35 DROP OFF ONLY PROCEED WITH PROSPECTON ROAD<br>RBAN RANK DROP OFF AND LOAD BACK TO EMADUNGENI. |
| 12.5     | 2206LS2206LS00                     | 056320 - DURBAN TO QOLOQOLO.  |                  |   |
|          | FROM APPROVE<br>LOCATION.          | TAXI RANK LOAD AND PROCEED WITH M4 PROC   | CEED WITH N2 SOL | ITH AND PROCEED WITH P197 TO P75 AND QOLOQOLO GET TO  |
| 12.6     | 2206LS2206LS00                     | 0056322 - TURTON TO QOLOQOLO.   |                  |   |
|          |                                    | ED TAXI RANK LOAD AND PROCEED TO SPOFU RO   | DAD PROCEED WI   | TH LELLOS DRIFT 5 TO QOLOQOLO LOCATION.   |
| 12.7     | FROM APPROVE                       |   |                  | M4 PROCEED N2 SOUTH AND PROCEED WITH P197 TO P75 AND  |
| 12.8     |                                    | LELLOS DRIFT 5 TO D955 TO NOMOYI LOCATION<br>0056325 - DURBAN TO EMADUNGENI         |                  |   |
| 12.8     | FROM APPROVE                       |   | DCEED WITH N2 SC | OUTH PROCEED WITH P197 TO P75 PROCEED WITH UMGAI ROAD   |
| 12.9     |                                    | 1056328 - DADENI TO DURBAN  |                  |   |
|          | FROM APPROVE                       |   | ROCEED LELLOS D  | RIFT TO P75 PROCEED WITH N2 NORTH PROCEED WITH M4   |
| 12.10    |                                    | 0056329 - HYMAN TO TURTON   |                  |   |
|          | FROM APPROVE                       | ED TAXI LOAD PROCEED WITH LELLOS DRIFT 5 PI   | ROCEEWD WITH S   | POFU ROAD TO TURTON LOCATION.   |
| 12.11    |                                    | 0056330 - LELLOS DRIFT TO TURTON  |                  |   |
|          | FROM APPROVE                       | ED TAXI RANK LOAD PROCEED WITH LELLOS DRII  | FT 5 TO SPOFU RC | AD PROCEED TO TURTON LOCATION.  |
| 12.12    |                                    | 0056331 - LELLOS DRIFT TO DURBAN  | -                |   |
|          |                                    | ED TAXI RANK AND PROCEED EITH LELLOS DRIFT<br>ROCEED WITH M4 TO WARWICK TAXI RANK.  | 5 PROCEED WITH   | D955 BHOBHWENI LOATION PROCEED TO R102 PROCEED WITH   |
| 12.13    | 2206LS2206LS00                     | 056332 - EMADUNGENI TO UMGOHA   |                  |   |
|          | FROM APPROVE                       | ED TAXI RANK LOAD AND PROCEED WITH MADUN  | IGENI ROAD PROC  | EED WITH P75 TO P197 PROCEED TO UMHOHA TAXI RANK.   |
| 12.14    | 2206LS2206SH1                      | 0056326 - QOLOQOLO TO SCOTTBURGH  |                  |   |
|          | TAXI RANK.                         |   | PROCEED WITH F   | 197VIA UMZINTO PROCEED WITH P22 TO P23 TO SCOTTBURGH  |
| 12.15    | 2206SH2206LS1                      | 0056327 - SCOTTBURGH TO QOLOQOLO  |                  |   |
|          |                                    | ED TAXI TRANK LOAD PROCEED WITH P23 TO P22  | PROCEED WITH F   | P197 TO P75 TO QOLOQOLO LOACTION.   |
| 12.16    | 2209WC22066V1                      | 0055990 - QOLOQOLO TO UMZINTO.  |                  |   |
|          |                                    | LO TAXI RANK PICK UP AND PROCEED WITH ROA   | D P75 JOINING UN | ZINTO TAXI RANK DIRECT AND RETURN.  |
| 12.17    | FROM QOLOQO                        |   |                  | PICK UP AND PROCEED WITH SPOFU ROAD PICK UP AND   |
|          |                                    | R102 DIRECT TO PORT SHEPSTONE RANK AND L  |                  |   |

|       |   | <b>transport</b> Department: Transport Province of KwaZulu-Nata    | ıl   | GAZETTE<br>LGKZNG48-2023-MAR<br>REGION: ALL  |
|-------|---|--|--|--|
| 12.18 | 2209WC2206LS0                                   | 0055991 - QOLOQOLO TO DURBAN.                                      |  |  |
|       | OFF ONLY PROD<br>OFF ONLY PROD                  | CEED TO M35 ROAD DROP OFF ONLY<br>CEED TO R102 DROP OFF ONLY PROC  | PROCEED WITH PROSPECTON ROAD JOIN  | EWAY PROCEEDING TO DURBAN JOYNER ROAD DROP<br>NING OLD MAIN ROAD ISIPINGO JOINING M35 DROP<br>NLY PROCEED TO M4 FREEWAY TO DURBAN RANK IN<br>WA QOLOQOLO.                        |
| 12.19 | 2209WC2206LS0                                   | 0055995 - NOMOYI TO DURBAN   |  |  |
|       | PICK UP AND PE<br>RANK DROP OF<br>WITH M35 DROF | ROCEED WITH ROAD P197 INTO UMZII<br>F ONLY PROCEED WITH N2 FREEWAY | NTO TAXI RANK, DROP OFF ONLY WITH R(<br>/ INTO ISIPINGO DROP OFF ONLY, PROCE<br>OAD WITH RANA ROAD DROP OFF ONLY P | ELLOS DRIFT 5 PICK UP A PROCEED WITH ROAD P75<br>DAD P22 JOIN P23 ROAD INTO SCOTTBURGH TAXI<br>ED WITH JOYNER ROADE DROP OFF ONLY PROCEED<br>ROCEED WITH M35 DROP OFF ONLY CROSS |
| 12.20 | 2209WC2209WC                                    | 00055992 - QOLOQOLO TO TURTON                                      |  |  |
|       |   | LO PROCEED WITH P75 PICK UP AND<br>NK AND LOAD BACK TO QOLOQOLO.   | PROCEED WITH LELLOS DRIFT 5 PICK UP  | PROCEED WITH SPOFU ROAD PICK UP AND PROCEED  |

|      |   | <b>transport</b> Department: Transport Province of KwaZulu-Natal  |   | GAZETTE<br>LGKZNG48-2023-MAR<br>REGION: ALL   |
|------|---|---|---|---|
| 1)   | Application Nur   | <b>mber:</b> APP0151346   | 2)  | Gazette Number: LGKZNG48-2023-MAR   |
| 3)   | Applicant: PS L<br>ID NO. 0211295<br>Association: N           |   | 4)  | Applicant Address:<br>P.O BOX 40887<br>PORT SHEPSTONE<br>4240   |
| 5)   | Existing Licenc<br>ID NO. NOT APP                             | e Holder: NOT APPLICABLE<br>PLICABLE  | 6)  | Existing Licence Holder Address:<br>NOT APPLICABLE  |
| 7)   | Type of applica   | tion: NEW OPERATING LICENCE   | 8)  | Operating Licence Number: LGKZN1003000878   |
| 9)   | Vehicle Type: N   | IINIBUS   | 10)   | 1 X 15 (SEATED) + 0 (STANDING)  |
| 11)  | Region: UGU-O   | GWINI   |   |   |
| 12.1 | 2206LS22067A1   | 0054998 - GUGULETHU TO PORT SHEPSTONE   |   |   |
|      | CHURCH, FAITH<br>SETTLEMENT S<br>MANDELA DRIV                 | I CHURCH, KWATATA, NQOKO BOTTLE STORE, MDLI<br>TORE, TURN LEFT IZOTSHA ROBOTS, ZEST, APOST<br>E GATES, PORT NATAL, TAJ HOTEL, TURN LEFT ROB | JNGWANA, SAN<br>DDEN, MEMEZI, I                   | P55 NORTON FARM. NYANDEZULU RANK, KWANTAKA, BOMELA<br>GWENI RANK, BETENIA, SPORT GROUND, FLUSNER FARM<br>NORWEGIAN CHURCH, KZT, JOIN N2 MARBURG AND TURN RIGHT<br>I INTO PORT SHEPSTONE RANK DIRECT AND RETURN.   |
|      | (THESE ARE PIC  | CKING AND DROPPINGS).   |   |   |
|      | ALTERNATIVE 1   | l.  |   |   |
|      | MADLALA, MAN  | SFIELD FARM, LAYNETTE ROAD, D178 MCHUNU STC   | RE, MBUMBAZI,                                     | 5 PADDOCK ROAD, TURN LEFT AT PLANGWENI, MATHANGE,<br>TURN OFF NORTON FARM, NYANDEZULU TAXI RANK, PROCEED<br>TREET TO PORT SHEPSTONE TAXI RANK DIRECT AND RETURN.  |
|      | ALTERNATIVE 2   | 2.  |   |   |
|      |   | MAFU, NO. 1 THINGWANA BRIDGE, MADWALENI, KW   |   | MZINDLE, KWA MAFU, NO1. THINGWANA BRIDGE, MADWALENI,<br>JILWAY TRACKING TURN RIGHT P55 USING ROUTE STATE ON   |
|      | ALTERNATIVE 3   | 3.  |   |   |
|      | OF GOD, SANG<br>OSLO BEACH 0                                  | WENI, BUYANI, CROSS IZOTSHA ROBOTS P55, FOSI,<br>1, OLSO BEACH 02, DAWN VIEW, SHIP WRECK, HOSF  | TURN LEFT MYO<br>PITAL, CORNER S                  | 255 NYANDEZULU, KWANTAKA, BOMELA, KWATATA, ASSEMBLIES<br>DLA, DRIVE INN, MC DONALD FARM, NASH GARAGE, BOBOYI RIVER,<br>STREET, MCARTHUR STREET REYNOLD STREET, DENNIS<br>INTO RIDER STREET INTO PORT SHEPSTONE TAXI RANK DIRECT   |
| 12.2 | 22067A22067A0   | 0054999 - NYANDEZULU TO PORT SHEPSTONE  |   |   |
|      | NDUMENI FARM<br>PROCEED TO P                                  | 1 TURN OFF DIP TANK, WESELI, BHULUNGA, THAFEN<br>ORT SHEPSTONE USING PARAGRAPH 01 DIRECT AN   | II KWAHLONGWA                                     | TORE ROAD A442, MAPHUMULO, NKOMO, DLANGENI ESIKHALENI,<br>A, BHEQU, BRIDGE, INSINGIZI SCHOOL D1055 BACK TO P55<br>NDEZULU P55 PROCEED TO PORT SHEPSTONE TURN RIGHT TO<br>URN AROUND PROCEED AND JOIN P55 TO PORT SHEPSTONE TAXI   |
| 12.3 | 2206F42206EZ0   | 0055000 - NYANDEZULU TO MARGATE   |   |   |
|      | TAXI RANK, BET  | THANI SPORT GROUND, BUYANI, CROSS ROBOTS P  | 5, FOSI, SHELLY<br>OUGLAS MITCH                   | LEMBE FLUSNERS FARM, STAND PIPE, MSIKABA A2410, SANGWENI<br>' BEACH BUS STOP, TURN RIGHT AND JOIN R620. PICK & PAY,<br>EL BIRD PARK DROP OFF, FEDERATED TIMBERS, MANABA, LUCKYS   |
| 12.4 | 2206EZ2206EZ0   | 0055001 - SANGWENI TO MARGATE   |   |   |
|      |   | NI TAXI RANK TURN LEFT TO ROAD D1014, MZOTHO<br>RN AROUND TO P55 TOWARDS, MARGATE DIRECT A  |   | GUMBI, MTOLO PICK UP, NKOSI NDWALANE, IZOTSHA RIVER   |
| 12.5 |   | 0055002 - ESIGQONGWENI TO PORT SHEPSTONE  | -   |   |
|      | STORE, MDLUN  | GWANA, SANGWENI, RANK, BETINIA, SPORT GROUN<br>MEMEZI, NORWEGIAN CHURCH, KZT JOIN N2 MARB   | ID, KLUSNER FÅ                                    | BOMELA CHURCH, FAITH MISSION, KWATATA, NQOKO BOTTLE<br>RM SETTLEMENT STORE, TURN LEFT IZOTSHA ROBOTS, ZEST,<br>RIGHT INTO MANDELA DRIVE, BATES, PORT SHEPSTONE TAXI   |
| 12.6 | 22067A2206EZ0   | 0055003 - ESIGQONGWENI TO MARGATE   |   |   |
|      | BOTTLE STORE<br>KWAFOSI, SOU<br>PARK DROP OF<br>SANDS, TURN F | :, MDLUNGWANA, SANGWENI RANK, BETINA SPORT<br>TH COAST MALL, JOIN R620. SHELLY BEACH BUS ST<br>F, FEDERATED TIMBERS, MANABA, LUCKY LOMATI,  | ground, klusi<br>"Op, union mot<br>Midas, turn le | TAKA, BOMELA CHURCH, FAITH MISSION, KWATATA, NQOKO<br>VER FARM SETTLEMENT STORE, GO THROUGH IZOTSHA ROBOTS,<br>ORS, ST MITCHEL, UVONGO BUS STOP, DOUGLAS MITCHEL, BIRD<br>FT AT ROBOT INTO MARINE DRIVE, MARGATE HOTEL, MARGATE<br>SAPS, AND TURN LEFT INTO R620 TO MARGATE TAXI RANK |

|      |  | <b>transport</b><br>Department:<br>Transport<br><b>Province of KwaZulu-Natal</b>               |             | GAZETTE<br>LGKZNG48-2023-MAR<br>REGION: ALL   |
|------|--|--|-------------|---|
| 1)   | Application Nur                                      | nber: APP0151347   | 2)          | Gazette Number: LGKZNG48-2023-MAR   |
| 3)   | Applicant: PMS<br>ID NO. 67012854<br>Association: KV |  | 4)          | Applicant Address:<br>PO BOX 24547<br>ISIPINGO  |
|      |  |  |             | 4110  |
| 5)   | Existing Licence<br>ID NO. NOT APP                   | e Holder: NOT APPLICABLE<br>PLICABLE   | 6)          | Existing Licence Holder Address:<br>NOT APPLICABLE  |
| 7)   | Type of applicat                                     | ion: NEW OPERATING LICENCE   | 8)          | Operating Licence Number: LKNKZN0117918   |
| 9)   | Vehicle Type: M                                      | INIBUS TAXI  | 10)         | 1 X 9-16 (SEATED) + 0 (STANDING)  |
| 11)  | Region: NINGIZ                                       | MU 2   |             |   |
| 12.1 | FROM Z RANK, J                                       | TO NGWENYA GROVE, TURN RIGHT INTO BOYI SIMELA  |             | HT INTO DINIZULU GROVE, TURN RIGHT INTO BHUBESI PLACE AA,<br>LEFT INTO MUGABE ROAD, LEFT INTO SOUTH SPINAL ROAD AND   |
| 12.2 | 2206QB21004R0  | 0049766 - UMLAZI SECTION Z TO DURBAN METRO   |             |   |
|      | SECTION, SOUT  | H SPINAL ROAD, TURN INTO BHAMBATHA STREET, TU<br>LN, TURN RIGHT INTO MAFUKUZELA STREET, TURN L | RN INTO SHA | AA AND RETURN RIGHT INTO SOUTH SPINAL ROAD TO CC<br>KA CIRCLE (BB). TURN RIGHT INTO BHAMBATHA STREET, TURN<br>QHOBOZA CRESCENT, TURN LEFT INTO MNYANDU ROAD, TURN<br>LEFT INTO SOUTH SPINAL ROAD AND PROCEED AND PROCEED AS |

| 2    |   | <b>transport</b> Department: Transport Province of KwaZulu-Natal   |   | GAZETTE<br>LGKZNG48-2023-MAR<br>REGION: ALL  |
|------|---|--|---|--|
| 1)   | Application Nu                                      | mber: APP0151349   | 2)  | Gazette Number: LGKZNG48-2023-MAR  |
| 3)   | Applicant: PMS<br>ID NO. 6701285<br>Association: KV |  | 4)  | Applicant Address:<br>PO BOX 24547<br>ISIPINGO   |
| 5)   | Existing Licence<br>ID NO. NOT API                  | Re Holder: NOT APPLICABLE<br>PLICABLE  | 6)  | 4110<br>Existing Licence Holder Address:<br>NOT APPLICABLE   |
| 7)   | Type of applica                                     | tion: NEW OPERATING LICENCE  | 8)  | Operating Licence Number: LKNKZN017227   |
| 9)   | Vehicle Type: N                                     | INIBUS TAXI  | 10)   | 1 X 9-16 (SEATED) + 0 (STANDING)   |
| 11)  | Region: NINGIZ                                      | :MU 2  |   |  |
| 12.1 | FROM Z RANK,  | TO NGWENYA GROVE, TURN RIGHT INTO BOYI SIMELA  | AD, TURN RIG<br>ANE AVENUE,                   | SHT INTO DINIZULU GROVE, TURN RIGHT INTO BHUBESI PLACE AA,<br>LEFT INTO MUGABE ROAD, LEFT INTO SOUTH SPINAL ROAD AND   |
|      | SECTION, SOUT                                       | TH SPINAL ROAD, TURN INTO BHAMBATHA STREET, TU<br>E LN. TURN RIGHT INTO MAFUKUZELA STREET. TURN I  | JRN INTO SHA<br>LEFT INTO MS                  | AA AND RETURN RIGHT INTO SOUTH SPINAL ROAD TO CC<br>KA CIRCLE (BB). TURN RIGHT INTO BHAMBATHA STREET, TURN<br>SOHOBOZA CRESCENT, TURN LEFT INTO MNYANDU ROAD, TURN<br>LEFT INTO SOUTH SPINAL ROAD AND PROCEED AND PROCEED AS                         |
| 12.3 | 2206QB21004R0                                       | 00049767 - UMLAZI SECTION Z TO DURBAN METRO  |   |  |
|      | RIGHT INTO 107<br>LEFT INTO MR6                     | 7159, RIGHT INTO SOUTH SPINAL ROAD, TURN INTO (M   | R60), UMBUM                                   | AD 2474 AND RETURN ALONG ROAD 2456, RIGHT INTO ROAD 2403,<br>BULU ROAD TO Y SECTION PHILANI AREA AND RETURN, TURN<br>RIGHT INTO MAYIBUYE DRIVE, TURN LEFT INTO GUM TREE  |
| 12.4 | 2206QB21004R0                                       | 00049768 - UMLAZI SECTION Z TO DURBAN METRO  |   |  |
|      | FROM Z RANK<br>BANANA ROAD<br>PROCEED AS P          | , LEFT JOIN UMDLEBE ROAD, RIGHT INTO ROAD 1603 IF  | , TURN RIGHT<br>NTO ROAD 17                   | INTO ROAD 1603, TURN RIGHT INTO UMDLEBE ROAD, RIGHT INTO<br>03, 1702, UNIT 17, TURN RIGHT, JOIN MANGOSUTHU HIGHWAY AND   |
| 12.5 | 2206QB21004R0                                       | 00049769 - UMLAZI SECTION Z TO DURBAN METRO  |   |  |
|      | ROAD, TURN RI<br>TURN LEFT INT<br>JOIN M4 FREEV     | IGHT INTO ROAD 2403, INTO MAYIBUYE STREET, TURN<br>O ROAD 421 AND JOIN MANGOSUTHU HIGHWAY, V ROI   | LEFT INTO PI<br>BOT, PASS EZ<br>, TURN LEFT I | ENZANGAKHONA CLOSE AND RETURN RIGHT INTO SOUTH SPINAL<br>HAMBILI ROAD, P SECTION, TURN RIGHT INTO MAYIBUYE DRIVE,<br>IMBUZINI, PASS MSHIYENI HOSPITAL, PASS REUNION, JOIN M30,<br>NTO FIELD STREET, TURN LEFT INTO PINE STREET, ALONG<br>IN REVERSE. |
|      | ROAD, RIGHT IN<br>INTO SARNIA R<br>ROAD AND PRO     | NTOMANGOSUTHU HIGHWAY TO SOUTH COAST ROAD<br>OAD, INTO UMBILO ROAD, RIGHTINTO BEREA ROAD, LI<br>DCEED TO MARKET RANK 101/50, AND RETURN.         | PASS WEMA,<br>EFT INTO WAI                    | SHT INTO ROAD 1603, INTOEPHRAIM MDALA INTO MAPHUMULO<br>MOBENI, CLAIRWOOD, LEFT INTO EDWIN SWALES VCDRIVE RIGHT<br>RWICK AVENUE, RIGHT INTO ALICE STREET, RIGHT INTO MARKET  |
|      | SOUTH COAST   | ROAD, RIGHT INTO SOUTH COAST ROAD, PROCEED TO  | O JOIN M4 INK                                 | NING LEFT INTO EZIMBUZINI TAXI RANK OR PROCEED JOINING OLD<br>COSI ALBERTLUTHULI FREEWAY AND PROCEED TO RANK 101/50.   |
|      | HIGHWAY INTO  | GOSUTHU HIGHWAY TURN LEFT INTO OFF RAMP "TO I<br>SOUTH COAST ROAD AND PROCEED TO THE M4 (INKO<br>NUE, RIGHT INTO ALICE STREET, RIGHT INTO MARKET | OSI ALBERT L                                  | SPITAL AND TURNING LEFT INTO AN ONRAMP TO MANGOSUTHU<br>UTHULI FREEWAY). LEFT INTO MOORE ROAD OFF RAMP INTO<br>ROCEED TO RANK 101/50 ON MARKET ROAD.   |
|      | WARWICK AVE   |  |   |  |
|      | ALTERNATIVE   |  |   |  |
|      | ALTERNATIVE<br>5.5. FROM M4 R<br>ROAD, INTO LE      | RIGHT INTO WEST STREET INTO POINT ROAD, RIGHT "II  | ALICE STREE                                   | RACE, RIGHT INTO STANGER STREET, LEFT INTO ORDNANCE<br>ET, RIGHT INTO MARKET ROAD AND PROCEED TO RANK 101/50 ON<br>SE.   |

|       |   | transport  |                                 | GAZETTE   |
|-------|---|--|---------------------------------|---|
| - 9   |   | Department:  |                                 | LGKZNG48-2023-MAR   |
| 4     | ALL ALL ALL   | Transport<br>Province of KwaZulu-Natal   |                                 | REGION: ALL   |
| 1)    | Application Nur                                       | nber: APP0151360   | 2)                              | Gazette Number: LGKZNG48-2023-MAR   |
| 3)    | Applicant: MA Z<br>ID NO. 70092953<br>Association: BE |  | 4)                              | Applicant Address:<br>P.O BOX 1109<br>PORT SHEPSTONE<br>4240  |
| 5)    | Existing Licence<br>ID NO. NOT APP                    | e <b>Holder:</b> NOT APPLICABLE<br>PLICABLE  | 6)                              | Existing Licence Holder Address:<br>NOT APPLICABLE  |
| 7)    | Type of applicat                                      | ion: NEW OPERATING LICENCE   | 8)                              | Operating Licence Number: NOTAVAILABLE  |
| 9)    | Vehicle Type: M                                       | INIBUS   | 10)                             | 1 X 15 (SEATED) + 0 (STANDING)  |
| 11)   | Region: UGU-O   | GWINI  |                                 |   |
| 12.1  | 22067A22067A00  | 0052413 - ST FAITHS TO PORT SHEPSTONE  |                                 |   |
|       | FROM APPROVE  | ED TAXI RANK IN ST FAITHS TURN INTO P68/1 AND II<br>NE. OFFLOAD, LOAD AND RETURN ALONG THE FO  | NTO P68/2. PRO<br>RWARD ROUTE I | CEED ALONG P68/2, INTO P3-1, INTO APPROVED TAXI RANK IN<br>N REVERSE.   |
| 12.2  |   | 0052414 - ENQANQALA TO PORT SHEPSTONE  |                                 |   |
|       | ALONG P68/1, IN                                       |  |                                 | 921 AND AT THE T-JUNCTION, TURN RIGHT INTO P68/1. PROCEED<br>RANK IN PORT SHEPSTONE. OFFLOAD, LOAD AND RETURN                         |
| 12.3  | 22067A22067A0   | 0052415 - EMVUZANA TO PORT SHEPSTONE   |                                 |   |
|       | INTO P68/2. PR  |  |                                 | RIGHT INTO D1115 OR INTO D945 AND / OR PROCEED WITH D1115,<br>IK IN PORT SHEPSTONE. OFFLOAD, LOAD AND RETURN ALONG                    |
| 12.4  | 22067A22067A00  | 0052417 - EMVUZANA TO PORT SHEPSTONE   |                                 |   |
|       | INTO P68/2, PRC                                       |  |                                 | RIGHT INTOD1115 OR INTO D945 AND / OR PROCEED WITH D1115,<br>K IN PORT SHEPSTONE. OFFLOAD, LOAD AND RETURN ALONG                      |
| 12.5  | 22067A22067A00  | 0052418 - NYAMANDE TO PORT SHEPSTONE   |                                 |   |
|       | JUNCTION TURI   |  |                                 | INTO A2899. PROCEED ALONG A2899 INTO A2900 AND AT THE T-<br>DVED TAX RANK IN PORT SHEPSTONE. OFFLOAD, LOAD AND                        |
| 12.6  | 22067A22067A00  | 0052419 - ST. FAITHS MISSION TO PORT SHEPSTON  | E                               |   |
|       |   | ED TAXI RANK IN ST. FAITHS MISSION TURN RIGHT I<br>D TAXI RANK IN PORT SHEPSTONE. OFFLOAD, LOA |                                 | A2337, INTO A2337, INTO D1054, INTO A2331, INTO P68/2 INTO P3-1<br>ALONG THE FORWARD ROUTE IN REVERSE.                                |
| 12.7  | 22067A22067A00  | 0052420 - MAHLOMENYAMA TO PORT SHEPSTONE   |                                 |   |
|       |   | ED TAXI RANK IN MAHLOMENYAMA INTO A2384 INTO<br>JRN ALONG THE FORWARD ROUTE IN REVERSE.        | ), P68/2, INTO P3               | 1, INTO APPROVED TAXI RANK IN PORT SHEPSTONE. OFFLOAD,  |
| 12.8  | 22067A22067A00  | 0052421 - NQCAZOLO TO PORT SHEPSTONE   |                                 |   |
|       |   | TO P68/2, INTO P3-1, INTO APPROVED TAXI RANK T/  |                                 | NTO D923 AT THE T-JUNCTION TURN LEFT INTO P68/1, PROCEED<br>NT SHEPSTONE. OFFLOAD, LOAD AND RETURN ALONG FORWARD                      |
| 12.9  | 22067A22067A00  | 0052422 - EMABHELENI TO PORT SHEPSTONE   |                                 |   |
|       |   |  |                                 | NTO A2340 AND AT THE T-JUNCTION, TURN LEFT INTO P68/1, INTO<br>AD AND RETURN ALONG FORWARD ROUTE IN REVERSE.                          |
| 12.10 | 22067A22067A00  | 0052423 - MAWULENI TO PORT SHEPSTONE   |                                 |   |
|       | THE T-JUNCTIO   |  | ALONG P68/2 INT                 | NI, INTO D859. PROCEED ALONG D859 AND PASS DWESHULU, AT<br>O P3-1, INTO APPROVED TAXI RANK IN PORT SHEPSTONE.                         |
| 12.11 | 2206F12206LS10  | 119263 - GUBHUZA TO DURBAN.  |                                 |   |
|       | WITH N2 (TOLL I                                       |  | HULI FREEWAY)                   | ITS JUNCTION WITH P68/1 BECOMING P68/2 TO ITS JUNCTION<br>LEFT TO MOORE ROAD OFF RAMP, ALONG MOORE ROAD RIGHT<br>INA LANE AND RETURN. |
|       |   | ESTRICTEDE FROM SETTING DOWN ON THE OUTW.  |                                 | RECEIVING THE UMTENTWENI INTERSECTION UNTIL REACHING<br>FTER LEAVING DURBAN UNTIL PASSING UMTETWENI                                   |

| 2               |  | transport<br>Department:   |   | • • •  | ZETTE  |
|-----------------|--|--|---|--|--|
| 2               |  | Transport  |   |  | IG48-2023-MAR  |
|                 | ALGORITHUNG SAUK   | Province of KwaZulu-Natal  |   | REGIO  | N: ALL   |
| )               | Application Nur  | nber: APP0151362   | 2)  | Gazette Number: LGKZNO   | 648-2023-MAR   |
| 3)              | Applicant: SY G<br>ID NO. 73112804<br>Association: TH  |  | 4)  | <b>Applicant Address:</b><br>P O BOX 157<br>HARDING<br>KWA ZULU NATAL              |  |
| 5)              | Existing Licence<br>ID NO. NOT APP   | e Holder: NOT APPLICABLE<br>PLICABLE   | 6)  | 4680<br>Existing Licence Holder A<br>NOT APPLICABLE                                | uddress:   |
| 7)              | Type of applicat   | tion: NEW OPERATING LICENCE  | 8)  | Operating Licence Number   | er: LGKZN1003000903  |
| .,<br>9)<br>11) | Vehicle Type: M<br>Region: UGU-O   | INIBUS   | 10)   | 1 X 15 (SEATED) + 0 (STA   |  |
| 11)             | -  | 0052004 - HARDING TAXI RANK TO DURBAN.   |   |  |  |
|                 | AND TURN TO T<br>ROAD, TURN RIG<br>(OFFLOAD & LO<br>YOU JOIN SMITH<br>FORWARD ROU  | 2HING LIVINGSTONE / HAWKINS STREET INTERS<br>HE RIGHT (EAST) PROCEED AND TURN LEFT INT<br>GHT TO OLD MAIN ROAD (TE HUIS), TURN RIGHT<br>AD), (SWINTON ROAD), PROCEED TO N2 UNTIL '<br>4 STREET, WARWICK AVENUE, OLD DUTCH ROA<br>TE IN REVERSE.                          | TO JOYNER ROAD, "<br>" TO MOBENI ROAD<br>YOU JOIN SMITH ST<br>.D, CENTENARY UN" | URN LEFT INTO PROSPECTON<br>JOIN HIMALAYAS ROAD (PEND<br>REET, WARWICK AVENUE, OLD | ROAD, TURN RIGHT TO WILCOX<br>LEBURY ROAD), TO RANK 59A<br>DUTCH ROAD, CENTENARY UNTIL |
| 12.2            | FROM APPROVE<br>STREET UNTIL<br>PROCEED ALON   | 0052007 - HARDING TAXI RANK TO IZINGOLWENI<br>ED TAXI RANK IN HARDING, TURN LEFT INTO FIE<br>/OU APPROACH THE LIVINGSTONE / HAWKINS S<br>IG N2AND TURN TO THE RIGHT (EAST) PROCEEI<br>0 AND RETURN ALONG THE FORWARD ROUTE IN<br>0 AND RETURN ALONG THE FORWARD ROUTE IN | LD STREET UPON F<br>TREET INTERSECT<br>D UNTIL YOU TURN                         | ON; TURN RIGHT INTO HAWKIN   | IS STREET LEADING TO N2.   |
| 2.3             | -  | 0052008 - HARDING TAXI RANK TO PIETERMARIT   |   |  |  |
|                 | FROM HARDING TAXI RANK, TURN LEFT TO FIELD STREET, UPON REACHING THE INTERSECTION, TURN LEFT INTO LIVINGSTONE STREET UNTIL<br>APPROACHING THE LIVINGSTONE / HAWKINS STREET INTERSECTION AND TURN RIGHT INTO HAWKINS STREET LEADING TO N2. AT N2, TURN TO TH<br>LEFT (WEST) PROCEED UNTIL TURNING RIGHT TO R56. PROCEED ALONG R56 AND PASS UMZIMKULU, IXOPO, RICHMOND, AND AT<br>PIETERMARITZBURG EITHER TURN LEFT INTO COLLEGE ROAD OR TURN LEFT INTO COMMERCIAL ROAD UNTIL JOINING LONGMARKET STREET INTO<br>APPROVED TAXI RANK IN PIETERMARITZBURG. OFFLOAD, LOAD AND RETURN ALONG THE FORWARD ROUTE IN REVERSE. |  |   |  |  |
|                 |  | F AT MZIMKHULU, IXOPO AND RICHMOND.  |   |  |  |
| 12.4            | FROM APPROVE<br>STREET UNTIL<br>PROCEED ALON   | 2052009 - HARDING TAXI RANK TO KOKSTAD.<br>ED TAXI RANK IN HARDING TURN LEFT INTO FIEL<br>/OU APPROACH THE LIVINGSTONE / HAWKINS S<br>IG N2 AND TURN LEFT (WEST) JOIN R56 AND PR<br>I THE FORWARD ROUTE IN REVERSE.  | STREET INTERSECT  | ON TURN RIGHT INTO HAWKIN  | S STREET LEADING TO N2.  |
| 12.5            | 22026D22026D0  | 0052010 - HARDING TAXI RANK TO EGUGWINI.   |   |  |  |
|                 | STREET UNTIL A   | ED TAXI RANK IN HARDING TURN LEFT TO FIELD<br>APPROACHING THE LIVINGSTONE / HAWKINS ST<br>IG N2 AND TURN TO THE RIGHT, PROCEED UNTI<br>UGVINI. OFFLOAD, LOAD AND RETURN ALONG T  | REET INTERSECTION   | N; TURN RIGHT INTO HAWKINS<br>E LEFT TO UMZIMKULU ROAD /                           | S STREET LEADING TO N2.  |
| 12.6            | FROM APPROVE   | 0052014 - HARDING TAXI RANK TO KWA MBOTHO<br>ED TAXI RANK IN HARDING TURN LEFT TO FIELD<br>APPROACHING THE LIVINGSTONE / HAWKINS ST<br>TURN RIGHT (EAST), PROCEED INTO APPROVEL<br>RSF   | STREET UPON REA   | N, TURN RIGHT INTO HAWKINS   | S STREET LEADING TO N2. PROCEED  |
| 2.7             |  | 0052016 - HARDING TAXI RANK TO NYUSWA.   |   |  |  |
|                 | STREET UNTIL   | ED TAXI RANK IN HARDING TURN LEFT TO FIELD<br>YOU APPROACH THE LIVINGSTONE / HAWKINS S<br>IG N2 AND TURN RIGHT (EAST), PROCEED INTO<br>TE IN REVERSE.  | STREET INTERSECT  | ON; TURN RIGHT INTO HAWKIN   | IS STREET LEADING TO N2.   |
| 2.8             |  | 0052022 - HARDING TO BIZANA.   |   |  |  |
|                 | FROM APPROVE<br>INTO R56 TO AP<br>ROUTE IN REVE  | ED TAXI RANK HARDING PROCEED ALONG HAWI<br>PROVED TAXI RANK IN BIZANA IN THE EASTERN<br>RSE.   | KINS STREET INTO<br>N CAPE. OFFLOAD, I  | N2, PROCEED UNTIL YOU JOIN<br>OAD AND RETURN ALONG THE                             | GUNDRIFT/BIZANA, AND TURN LEFT<br>FORWARD ROUTE FORWARD                                |
| 12.9            | 22026D22067A10   | 0052006 - HARDING TO PORT SHEPSTONE  |   |  |  |
|                 | UNTIL APPROAC  | HARDING TAXI RANK, TURN LEFT TO FIELD STR<br>>HING THE LIVINGSTONE / HAWKINS STREET IN<br>N TO THE RIGHT (EAST) AND PROCEED TO APPI<br>TE IN REVERSE.  | TERSECTION, AND   | URN RIGHT INTO HAWKINS ST  | REET LEADING TO N2. PROCEED  |
| 12.10           | FROM APPROVE   | 0052012 - HARDING TO EKHWEZI<br>ED TAXI RANK IN HARDING TURN LEFT TO FIELD<br>APPROACHING THE LIVINGSTONE / HAWKINS ST   |   |  |  |

|       |  | <b>transport</b> Department: Transport Province of KwaZulu-Natal        |  | GAZETTE<br>LGKZNG48-2023-MAR<br>REGION: ALL  |
|-------|--|---|--|--|
| 12.11 | FROM APPROVE                                     | APPROACHING LIVINGSTONE / HAWKINS<br>TURN RIGHT (EAST), PROCEED INTO AF | O FIELD STREET UPON REACHING THE INTER<br>STREET INTERSECTION, TURN RIGHT INTO H<br>PROVED TAXI RANK IN SANTOMBE. OFFLOAD  | AWKINS STREET LEADING TO N2. PROCEED   |
| 12.12 | FROM APPROVE<br>STREET UNTIL A<br>ALONG N2 AND   | APPROACHING THE LIVINGSTONE/HAW   | U JOIN R56 (MANUBER) AND TURN RIGHT AND  | O HAWKINS STREET LEADING TO N2. PROCEED  |
| 12.13 | FROM APPROVE<br>STREET UNTIL Y<br>PROCEED ALON   | YOU APPROACH THE LIVINGSTONE / HA                                       | WKINS STREET INTERSECTION; TURN RIGHT II<br>NTIL YOU TURN TO THE RIGHT AT SINGISI RO/  | SECTION, YOU TURN LEFT INTO LIVINGSTONE<br>NTO HAWKINS STREET LEADING TO N2.<br>AD AND PROCEED INTO APPROVED TAXI RANK       |
| 12.14 | FROM APPROVE<br>UNTIL APPROAC<br>STREET TURN I   | CHING THE LIVINGSTONE / HAWKINS STI<br>LEFT AND PROCEED ALONG BIZANA RO | O FIELD STREET UPON REACHING THE INTER<br>REET INTERSECTION, TURN RIGHT INTO HAW<br>AD UNTIL YOU TURN TO THE LEFT TO KWA-GO<br>ALONG THE FORWARD ROUTE IN REVERSE. | KINS STREET LEADING TO N2. AT HAWKINS  |
| 12.15 | FROM APPROVE<br>LEFT INTO LIVIN<br>ROAD UNTIL YO | IGSTONE STREET UNTIL YOU APPROAC  |  | NE / FIELD STREET INTERSECTION, YOU TURN<br>TURN TO THE LEFT AND PROCEED WITH BIZANA<br>RANK. OFFLOAD, LOAD AND RETURN ALONG |
| 12.16 | FROM APPROVE<br>STREET UNTIL A<br>PROCEED ALON   | APPROACHING THE LIVINGSTONE / HAW                                       | O FIELD STREET UPON REACHING THE INTER<br>KINS STREET INTERSECTION; AND TURN RIG<br>D UNTIL TURNING TO THE LEFT (WEZA ROAD)<br>NG THE FORWARD ROUTE IN REVERSE.    |  |

|       | transport         Department:         Transport         Province of KwaZulu-Natal   |                              | <b>GAZETTE</b><br>LGKZNG48-2023-MAR<br>REGION: ALL  |  |  |
|-------|---|------------------------------|---|--|--|
| 1)    | Application Number: APP0151363  | 2)                           | Gazette Number: LGKZNG48-2023-MAR   |  |  |
| 3)    | Applicant: EB NHLENGETHWA<br>ID NO. 6110060333086<br>Association: ZAMOKUHLE TAXI ASSOCIATION (PAULPIETERS)  | 4)                           | Applicant Address:<br>P.O BOX 11<br>PAULPIETERSBURG<br>3180                                 |  |  |
| 5)    | Existing Licence Holder: NOT APPLICABLE<br>ID NO. NOT APPLICABLE  | 6)                           | Existing Licence Holder Address:<br>NOT APPLICABLE  |  |  |
| 7)    | Type of application: NEW OPERATING LICENCE  | 8)                           | Operating Licence Number: NOTAVAILABLE  |  |  |
| 9)    | Vehicle Type: MINIBUS   | 10)                          | 1 X 15 (SEATED) + 0 (STANDING)  |  |  |
| 11)   | Region: UTHUKELA  |                              |   |  |  |
| 12.1  | 2207J82100GN00052995 - LUNERBURG TO PAULPIETERSBURG<br>FROM APPROVED TAXI RANK AT LUNERBURG TO APPROVED TAXI IN<br>TO MIDDLE STREET, TURN LEFT STRAIGHT TO KRUGER STREET, STR   | PAULPIETTER<br>AIGHT INTO T  | RSBURG FROM LUNERBURG TO JOIN MARK STREET, TURN RIGHT<br>HE RANK, DROP AND PICK PASSENGERS. |  |  |
| 12.2  | 2207J82100GN00052998 - LUTHILUNYE TO PAULPIETERSBURG<br>FROM APPROVED TAXI RANK AT LUNTHILUNYE TO APPROVED TAXI R<br>RIGHT TO MIDDLE STREET, TURN LEFT STRAIGHT TO KRUGER STREE   |                              |   |  |  |
| 12.3  | 2207J92207J900052969 - BHADENI TO PAULPIETERSBURG<br>FROM PIENSRAND ROAD P271, TURN LEFT INTO HIGH STREET, TURN LEFT INTO KRUGER STREET INTO THE TAXI RANK, PICK AND DROP<br>PASSENGERS.  |                              |   |  |  |
|       | FROM PIENSRAND ROAD P271, TURN LEFT TO JOIN R33, STRAIGHT TO<br>STREET, TURN RIGHT INTO THE TAXI RANK AT KRUGER STREET, DRO   | O MARK STRE                  | ET, TURN LEFT INTO JOUBERT STREET, TURN RIGHT INTO KERK<br>PASSENGERS.                      |  |  |
| 12.4  | 2207J92207J900052972 - BILANYONI TO PAULPIETERSBURG.<br>FROM PIENSRAND ROAD P271, VIA NGWANYA, TURN LEFT TO JOINR3<br>INTO KRUGER STREET RIGHT INTO TAXI RANK, PICK AND DROP PASS   | 3, STRAIGHT<br>ENGERS.       | INTO MARK STREET, TURN LEFT INTO HIGH STREET, TURN LEFT                                     |  |  |
| 12.5  | 2207J92207J900052973 - DUMBE TO PAULPIETERSBURG<br>FROM DUMBE LOCATION TURN RIGHT TO JOIN R33, STRAIGHT INTO M<br>STREET, RIGHT INTO THE TAXI RANK, PICK AND DROP PASSENGERS  | IARK STREET                  | , TURN LEFT INTO HIGH STREET, TURN LEFT INTO KRUGER   |  |  |
| 12.6  | 2207J92207J900052974 - NKEMBENI TO PAULPIETERSBURG<br>FROM APPROVED TAXI RANK AT NKEMBENI TO APPROVED TAXI RANI<br>FROM PIENSRAND ROAD P271 TURN LEFT TO JOIN PAULPIETERSBUR<br>STRAIGHT INTO MARK STREET, TURN INTO HIGH STREET, TURN LEFT<br>PASSENGERS | G FROM THO                   | LAKELE JOIN PIENSRAND ROAD P271, TURN LEFT TO JOIN R33,                                     |  |  |
|       | FROM PIENSRAND ROAD P271, TURN LEFT TO JOIN R33, STRAIGHT TO<br>STREET, TURN RIGHT INTO THE TAXI RANK, PICK AND DROP PASSEN   |                              | ET, TURN INTO JOUBERT STREET, TURN RIGHT INTO KERK  |  |  |
| 12.7  | 2207.J92207.J900052975 - LONGRIDGE TO PAULPIETERSBURG<br>FROM APPROVED TAXI RANK AT LONGRIDGE TURN LEFT TO JOIN R3:<br>RIGHT INTO KRUGER STREET, STRAIGHT INTO THE RANK, DROP AND   | 3, STRAIGHT 1<br>PICK PASSEI | TO PAULPIETTERSBURG, TURN LEFT TO HIGH STREET, TURN<br>NGERS                                |  |  |
| 12.8  | 2207J92207J900052976 - APPROVED TAXI RANK AT LUJOJWANA TO AF  | PROVED TAX                   | I RANK IN PAULPIETTERSBURG.   |  |  |
|       | FROM LUJOJWANA, PIENSRAND ROAD P271, TURN LEFT TO JOIN R33<br>RIGHT INTO THE TAXI RANK, DROP AND PICK PASSENGERS.   | , STRAIGHT IN                | ITO MARK STREET, TURN LEFT INTO JOUBERT STREET, TURN  |  |  |
| 12.9  | 2207J92207J900052977 - MANGOSUTHU TO PAULPIETERSBURG<br>FROM MANGOSUTHU INTO PIENSRANS ROAD P271, TURN LEFT TO R3<br>INTO TAXI RANK, DROP AND PICK PASSENGERS   | 33, STRAIGHT                 | INTO MARK STREET, TURN INTO JOUBERT STREET, TURN RIGHT                                      |  |  |
| 12.10 | 2207J92207J900052978 - OPHUZANE TO PAULPIETERSBURG<br>FROM OPHUZANE, JOIN PIENSRAND ROAD P271, TURN LEFT TO JOIN<br>INTO KERK STREET, TURN RIGHT INTO THE TAXI RANK, DROP AND PI  |                              |   |  |  |
| 12.11 | 2207J92207J900052979 - THOLAKELE TO PAULPIETERSBURG<br>FROM APPROVED TAXI RANK IN THOLAKELE, JOIN PIENSRAND ROAD<br>HIGH STREET, TURN LEFT INTO KRUGER STREET, INTO THE RANK, PI  |                              |   |  |  |
| 12.12 | 2207J92207J900052980 - UBIVANYANA TO PAULPIETERSBURG<br>FROM UBIVANYANA TURN LEFT TO JOIN R33, STRAIGHT TO PAULPIET<br>STRAIGHT INTO THE RANK, PICK AND DROP PASSENGERS   | TERSBURG,                    | TURN LEFT TO HIGH STREET, TURN RIGHT INTO KRUGER STREET,                                    |  |  |
| 12.13 | 2207J92207J900052981 - KLEMPSLUST TO PAULPIETERSBURG<br>FROM APPROVED TAXI RANK KLEMPSLUST TURN LEFT TO JOIN R33,<br>INTO KRUGER STREET, STRAIGHT INTO THE RANK, DROP AND PICK F  |                              |   |  |  |

|  |   | <b>transport</b> Department:   |                | GAZETTE<br>LGKZNG48-2023-MAR  |  |  |  |
|--|---|--|----------------|---|--|--|--|
| 4  |   | Transport<br><b>Province of KwaZulu-Natal</b>  |                | REGION: ALL   |  |  |  |
| 1)   | Application Nur   | nber: APP0151365   | 2)             | Gazette Number: LGKZNG48-2023-MAR   |  |  |  |
| 3)   | Applicant: NG C<br>ID NO. 3404240<br>Association: IZI           |  | 4)             | Applicant Address:<br>PO BOX 16<br>IZINGOLWENI<br>4260                            |  |  |  |
| 5)   | Existing Licenc<br>ID NO. NOT APP                               | e Holder: NOT APPLICABLE<br>PLICABLE   | 6)             | Existing Licence Holder Address:<br>NOT APPLICABLE                                |  |  |  |
| 7)   | Type of applicat  | tion: NEW OPERATING LICENCE  | 8)             | Operating Licence Number: LGKZN1003001021   |  |  |  |
| 9)   | Vehicle Type: M   | IINIBUS  | 10)            | 1 X 15 (SEATED) + 0 (STANDING)  |  |  |  |
| 11)  | Region: UGU-O   | GWINI  |                |   |  |  |  |
| 12.1   | 21008S21008S0   | 0050687 - IZINGOLWENI TO EDEN STORE  |                |   |  |  |  |
|  | FROM IZINGOLV<br>REVERSE.                                       | VENI TAXI RANK TAKE P284 TO EDEN STORE APPROV  | /ED TAXI RANK  | . OFFLOAD, LOAD AND RETURN ALONG THE FORWARD ROUTE IN                             |  |  |  |
| 12.2   |   | 0050732 - FROM IZINGOLWENI TAXI RANK TAKE P284,<br>S THE FORWARD ROUTE IN REVERSE.               | TURN LEFT TO   | P57 ROAD AND INTO BIZANA TAXI RANK. OFFLOAD, LOAD AND                             |  |  |  |
| 12.3 21008S21008S00050736 - IZINGOLWENI TO ORIBI FLATS |   |  |                |   |  |  |  |
|  | FROM IZINGOLV   | VENI TAXI RANK TURN TO N2-22 ORIBI FLATS AND RE  | TURN ALONG     | THE SAME ROUTE.   |  |  |  |
| 12.4   | 21008S2100HE10050765 - IZINGOLWENI TO PORT SHEPSTONE TAXI RANK. |  |                |   |  |  |  |
|  | FROM IZINGOLV   |  | 22 STRAIGHT    | HROUGH TO PORT SHEPSTONE TAXI RANK AND RETURN ALONG                               |  |  |  |
| 12.5   | 21008S21008S0   | 21008S21008S00050769 - IZINGOLWENI TO THONJENI / MAHLABATHINI.                                   |                |   |  |  |  |
|  | FROM IZINGOLV   | VENI TAXI RANK, TURN LEFT TO N2-22, TURN RIGHT 1   | TO D860 TO TH  | ONJENI / MAHLABATHINI AND RETURN ALONG THE SAME ROUTE.                            |  |  |  |
| 12.6   | 21008S21008S0   | 0050773 - IZINGOLWENI TO THUNGWA TAXI RANK.  |                |   |  |  |  |
|  |   | VENI TAXI RANK TURN LEFT TO N2-22, TURN RIGHT T<br>TE IN REVERSE.                                | O D1084 TO T⊦  | UNGWA TAXI RANK. OFFLOAD, LOAD AND RETURN ALONG THE                               |  |  |  |
| 12.7   | 2209WC2209WC  | 00050609 - IZINGOLWENI TO GCILIMA BAMBULA  |                |   |  |  |  |
|  |   | ED TAXI RANK IN IZINGOLWENI, INTO P284. PROCEED<br>GCILIMA TAXI RANK, OFFLOAD, LOAD AND RETURN A |                | NTO APPROVED TAXI RANK BAMBULA TAXI RANK, TURN LEFT TO<br>RWARD ROUTE IN REVERSE. |  |  |  |
| 12.8   | 22064C2206LS1   | 22064C2206LS10050681 - IZINGOLWENI TO CHIBINI  |                |   |  |  |  |
|  |   | ED TAXI RANK IN IZINGOLWENI TURN RIGHT INTO P28  | 34,INTO N2,TUF | N LEFT INTO P58, TO CHIBINI TAXI RANK. OFF LOAD, LOAD AND                         |  |  |  |
| 12.9   | 21008S21004R1   | 0050684 - IZINGOLWENI TO DURBAN  |                |   |  |  |  |
|  |   | ED TAXI RANK IN IZINGOLWENI, TURN LEFT INTO N2-2<br>), LOAD AND RETURN ALONG THE FORWARD ROUTE   |                | EFT INTO M4. PROCEED ALONG M4 TO DURBAN APPROVED TAXI                             |  |  |  |
| 12.10  | 21008S21008S0   | 0050709 - IZINGOLWENI RURAL TO HARDING   |                |   |  |  |  |
|  |   | VENI TAXI RANK TURN LEFT TO N2-22.PROCEED ALO<br>TE IN REVERSE.                                  | NG N2-22 INTO  | HARDING TAXI RANK.OFFLOAD, LOAD AND RETURN ALONG THE                              |  |  |  |
| 12.11  |   | 0050719 - IZINGOLWENI TO MARGATE   |                |   |  |  |  |
|  | FROM IZINGOLV<br>ROUTE.   | VENI TAXI RANK TAKE P284 AND TURN LEFT TO P732   | AND STRAIGH    | T TO MARGATE TAXI RANK AND RETURN ALONG THE SAME                                  |  |  |  |

|          |  | transport<br>Department:   |  | GAZETTE<br>LGKZNG48-2023-MAR   |
|----------|--|--|--|--|
| 4        |  | Transport<br><b>Province of KwaZulu-Natal</b>  |  | REGION: ALL  |
| 1)       | Application Nur  | nber: APP0151366   | 2)   | Gazette Number: LGKZNG48-2023-MAR  |
| 3)       | Applicant: TD P<br>ID NO. 57030104<br>Association: ZA  |  | 4)   | Applicant Address:<br>P.O BOX 731<br>PAULPIETERSBURG<br>KWAZULU-NATAL<br>3180  |
| 5)       | Existing Licence<br>ID NO. NOT APP   | e <b>Holder:</b> NOT APPLICABLE<br>PLICABLE  | 6)   | Existing Licence Holder Address:<br>NOT APPLICABLE   |
| 7)<br>9) | Type of applicat<br>Vehicle Type: M  | ion: NEW OPERATING LICENCE<br>INIBUS   | 8)<br>10)  | Operating Licence Number: LGKZN0303000676<br>1 X 15 (SEATED) + 0 (STANDING)  |
| 11)      | Region: UTHUK  |  | 10,  |  |
| 12.1     | FROM APPROVE   | 0052995 - LUNERBURG TO PAULPIETERSBURG<br>ED TAXI RANK AT LUNERBURG TO APPROVED TAXI IN I<br>EET, TURN LEFT STRAIGHT TO KRUGER STREET, STR.  | PAULPIETTER<br>AIGHT INTO 1  | RSBURG FROM LUNERBURG TO JOIN MARK STREET, TURN RIGHT<br>THE RANK, DROP AND PICK PASSENGERS.   |
| 12.2     | FROM APPROVE   | 0052998 - LUTHILUNYE TO PAULPIETERSBURG<br>ED TAXI RANK AT LUNTHILUNYE TO APPROVED TAXI R<br>LE STREET, TURN LEFT STRAIGHT TO KRUGER STREE   |  | PIETTERSBURG FROM LUTHILUNYE TO JOIN MARK STREET, TURN<br>INTO THE RANK,   |
| 12.3     | FROM PAULPIE<br>STREET, JOIN R<br>PASSENGERS, S  | 33, STRAIGHT ON WITH R33, TURN RIGHT TO R34, PAS   | GHT TO JOUE<br>S OSIZWENI,   | SERT STREET, TURN RIGHT TO KERK STREET, TURN LEFT TO HIGH<br>AND DROP PASSENGERS, PASS MADADENI AND DROP<br>TREET AND TURN RIGHT WITH ALLEN STREET, STRAIGHT TO  |
| 12.4     | FROM PAULPIE<br>LEFT TO HIGH S<br>PASSENGERS, I<br>STRAIGHT INTO<br>PASSENGERS, I<br>AND R102, PAS   | TREET TO JOIN R33, PASS STILWATER, STRAIGHT INT<br>PASS TUGELA FERRY TAXI RANK AND DROP PASSENG<br>THE RANK AND DROP PASSENGERS PASS COLENSO<br>PASS PIETERMARITZBURG AND DROP PASSENGERS, F   | O R33 TO DU<br>ERS, PASS C<br>STREET INTO<br>PASS MARIAN   | GHT TO JOUBERT STREET, TURN RIGHT TO KERK STREET, TURN<br>NDEE, TURN RIGHT INTO R33, PASS POMEROY AND DROP<br>OLENSO ROAD INTO R74, TURN LEFT R33 INTO COKEY STREET,<br>D R74, TURN LEFT R33, THROUGH TO NEW HANOVER AND DROP<br>HILL TOLL PLAZA, INTO N3, STRAIGHT TO DURBAN PASS N3 OR M4<br>IGENI ROAD, INTO R102, STRAIGHT INTO FYNN STREET, THROUGH   |
| 12.5     | 2100GN11008Z1  | 0053002 - PAULPIETTERSBURG TO JOHANNESBURG   |  |  |
| 40.0     | R33, PIET RETIE<br>PASSENGERS, I<br>TURN LEFT INTO<br>STREET, RIGHT<br>INTO DANWAL S<br>VOORTREKKER<br>ROAD AND GO 3<br>TO SPRINGS TA<br>THE R29, TURN<br>TURN RIGHT TO<br>DAGERHAM RO.<br>PASSENGERS, I<br>TO BOKSBURG<br>GERMISTON TA<br>LEFT INTO THE<br>RAMP, TURN LE<br>DROP AND PICK | F TAXI RANK AND DROP PASSENGERS, TURN TO N2 F<br>v2 FROM ERMELO, TURN RIGHT TO BORDER STREET,<br>JOUBERT STREET, RIGHT INTO ENNIS STREET, PASS<br>INTO BETHAL AT ROAD N17, FROM BETHAL TAXI RANK<br>ITREET, TURN RIGHT AND TAKE THE N17 TO TRICHARI<br>STREIGHT TO LEANDRA TAXI RANK AND DROP PASSE<br>ITRAIGHT TO LEANDRA TAXI RANK AND DROP PASSE<br>IRANK AND DROP PASSENGERS WITH THE R29 AND<br>RIGHT WITH R29, INTO PAUL KRUGER STREET AND T-<br>MAIN REEF ROAD, LEFT INTO THE R23 USING THE HE<br>AD, TURN LEFT TO BOLTON ROAD, TURN TO LIVERPOO<br>"ROM BENONI TAXI RANK, TURN RIGHT TO BURMINGH<br>TAXI RANK AND DROP PASSENGERS, TURN RIGHT TO<br>XI RANK, DROP AND PICK PASSENGERS, TURN RIGHT TO<br>XI RANK, DROP AND PICK PASSENGERS, TURN RIGHT TO<br>TI NTO CHARLES STREET, TURN RIGHT INTO HAL<br>TI NTO CHARLES STREET, TURN RIGHT INTO HE M2 TO<br>PASSENGERS. | ROM R33, PA<br>TURN LEFT II<br>5 ERMELO TA<br>6 AND DROP<br>0, FROM TRIC<br>VANK AND DR<br>VGERS USING<br>PASS DEVOI<br>1EN GO STRA<br>IDELBERG R.<br>DL ROAD, TLI<br>AM ROAD, LE<br>RONDEBULT<br>STON TAXI F<br>JOHANNESE | EFT TO JOUBERT STREET, TURN RIGHT TO MARK STREET, INTO<br>SS KERK STREET, PIET RETIEF TO ERMELO AND DROP<br>NTO WEDGE WOOD LANE, TURN RIGHT INTO SLUITEN STREET,<br>XI RANK AND DROP PASSENGERS, LEFT INTO OOSTHUIZEN<br>PASSENGERS, GO STRAIGHT INTO SCHEEPERS STREET, RIGHT<br>CHARD AND DROP PASSENGERS, GO STRAIGHT WITH<br>OP PASSENGERS, FROM KINGROSS TAXI RANK USE THE MAIN<br>3 THE N17 FROM LEANDRA USE NORDA STREET AND GO STRAIGHT TO<br>IGHT TO BENONI USING THE ERMELO ROAD, GO STRAIGHT TO<br>JGHT TO BENONI USING THE R29, TURN LEFT TO MAIN REEF ROAD,<br>DAD, RIGHT AT THE M56 LANCASTER ROAD, TURN RIGHT TO<br>RN LEFT TO LUTON ROAD TO BENONI TAXI RANK, DROP AND PICK<br>ISTT TO THE M56, LINCOLN ROAD, LEFT INTO COMMISSION STREET<br>ROAD M46 TO GERMISTON TURN RIGHT TO RAILWAY STREET TO<br>TANK, GO STRAIGHT, RAND ROAD, TURN RIGHT TO JACK STREET,<br>JURG AND TURN LEFT INTO HARROW ROAD USING THE M31 OFF<br>END STREET GO STRAIGHT TO NOORD AND CLAIM TAXI RANK, |
| 12.6     | FROM PIENSRA   | 052972 - BILANYONI TO PAULPIETERSBURG.<br>ND ROAD P271, VIA NGWANYA, TURN LEFT TO JOINR3:<br>ITREET RIGHT INTO TAXI RANK, PICK AND DROP PASS   |  | INTO MARK STREET, TURN LEFT INTO HIGH STREET, TURN LEFT  |
| 12.7     | FROM LUJOJWA   |  |  | (I RANK IN PAULPIETTERSBURG.<br>ITO MARK STREET, TURN LEFT INTO JOUBERT STREET, TURN   |
| 12.8     | 2207J92207J900   | E TAXI RANK, DROP AND PICK PASSENGERS.<br>052969 - BHADENI TO PAULPIETERSBURG<br>ND ROAD P271, TURN LEFT INTO HIGH STREET, TURN  | LEFT INTO KI   | RUGER STREET INTO THE TAXI RANK, PICK AND DROP   |
|          |  | ND ROAD P271, TURN LEFT TO JOIN R33, STRAIGHT TO<br>RIGHT INTO THE TAXI RANK AT KRUGER STREET, DRO   |  | ET, TURN LEFT INTO JOUBERT STREET, TURN RIGHT INTO KERK<br>PASSENGERS.   |
| 12.9     |  | 052970 - MDWADLAZA TO PAULPIETERSBURG<br>AZA INTO PIENSRAND P271,TURN LEFT TO JOIN R33, S  | TRAIGHT INT  | O MARK STREET TURN INTO JOUBERT  |
| 12.10    | FROM DUMBE L   | 052973 - DUMBE TO PAULPIETERSBURG<br>OCATION TURN RIGHT TO JOIN R33, STRAIGHT INTO N<br>INTO THE TAXI RANK, PICK AND DROP PASSENGERS   | IARK STREET  | T, TURN LEFT INTO HIGH STREET, TURN LEFT INTO KRUGER   |
| 12.11    | FROM APPROVE<br>FROM PIENSRA   |  | G FROM THO   | TTERSBURG<br>LAKELE JOIN PIENSRAND ROAD P271, TURN LEFT TO JOIN R33,<br>R STREET, RIGHT INTO THE TAXI RANK, DROP AND PICK  |
|          | STREET, TURN   | RIGHT INTO THE TAXI RANK, PICK AND DROP PASSEN   |  | ET, TURN INTO JOUBERT STREET, TURN RIGHT INTO KERK   |
| 12.12    | FROM APPROVE   | 052975 - LONGRIDGE TO PAULPIETERSBURG<br>ED TAXI RANK AT LONGRIDGE TURN LEFT TO JOIN R33<br>JGER STREET, STRAIGHT INTO THE RANK, DROP AND  |  | TO PAULPIETTERSBURG, TURN LEFT TO HIGH STREET, TURN<br>NGERS   |



## transport Department: Transport Province of KwaZulu-Natal

GAZETTE

LGKZNG48-2023-MAR REGION: ALL

| 12.13 | 2207J92207J900052977 - MANGOSUTHU TO PAULPIETERSBURG<br>FROM MANGOSUTHU INTO PIENSRANS ROAD P271, TURN LEFT TO R33, STRAIGHT INTO MARK STREET, TURN INTO JOUBERT STREET, TURN RIGHT<br>INTO TAXI RANK, DROP AND PICK PASSENGERS  |
|-------|--|
| 12.14 | 2207J92207J900052978 - OPHUZANE TO PAULPIETERSBURG<br>FROM OPHUZANE, JOIN PIENSRAND ROAD P271, TURN LEFT TO JOIN R33, STRAIGHT INTO MARK STREET, TURN INTO JOUBERT STREET, TURN RIGHT<br>INTO KERK STREET, TURN RIGHT INTO THE TAXI RANK, DROP AND PICK PASSENGERS           |
| 12.15 | 2207J92207J900052979 - THOLAKELE TO PAULPIETERSBURG<br>FROM APPROVED TAXI RANK IN THOLAKELE, JOIN PIENSRAND ROAD P271, TURN LEFT TO JOIN R33 STRAIGHT INTO MARK STREET, TURN LEFT INTO<br>HIGH STREET, TURN LEFT INTO KRUGER STREET, INTO THE RANK, PICK AND DROP PASSENGERS |
| 12.16 | 2207J92207J900052980 - UBIVANYANA TO PAULPIETERSBURG<br>FROM UBIVANYANA TURN LEFT TO JOIN R33, STRAIGHT TO PAULPIETTERSBURG, TURN LEFT TO HIGH STREET, TURN RIGHT INTO KRUGER STREET,<br>STRAIGHT INTO THE RANK, PICK AND DROP PASSENGERS                                    |
| 12.17 | 2207J92207J900052981 - KLEMPSLUST TO PAULPIETERSBURG<br>FROM APPROVED TAXI RANK KLEMPSLUST TURN LEFT TO JOIN R33, STRAIGHT TO PAULPIETTERSBURG, TURN LEFT TO HIGH STREET, TURN RIGHT<br>INTO KRUGER STREET, STRAIGHT INTO THE RANK, DROP AND PICK PASSENGERS                 |
| 12.18 | 2100GN2207J510055221 - PAULPIETERSBURG TO VRYHEID  |
|       | FROM TAXI RANK PAULPIETERSBURG TO VRYHEID, STRAIGHT TO NATAL SPAR, TURN RIGHT INTO R33, RIGHT INTO TAXI RANK IN VRYHEID.   |

|           | transport           Department:           Transport           Province of KwaZulu-Natal   |                                    | <b>GAZETTE</b><br>LGKZNG48-2023-MAR<br>REGION: ALL   |
|-----------|---|------------------------------------|--|
| 1)        | Application Number: APP0151373  | 2)                                 | Gazette Number: LGKZNG48-2023-MAR  |
| 3)        | Applicant: AB ZULU<br>ID NO. 6208055565082<br>Association: MANDINI-SUNDUMBILI AND TUGELA TAXI O.A   | 4)                                 | Applicant Address:<br>P O BOX 5083<br>SUNDUMBILI<br>4491   |
| 5)        | Existing Licence Holder: TA MSIMANGO<br>ID NO. 5910075295084  | 6)                                 | Existing Licence Holder Address:<br>P.O. BOX 5083<br>SUNDUMBILI  |
| _         | Turne of employed and NORMAL TRANSFER   | -                                  | 4490<br>Operating License Number LCK7N0002000726   |
| 7)        | Type of application: NORMAL TRANSFER<br>Vehicle Type: MINIBUS   | 8)                                 | Operating Licence Number: LGKZN0903000736<br>1 X 15 (SEATED) + 0 (STANDING)                                  |
| 9)<br>11) | Region: ILEMBE  | 10)                                | TX 15 (SEATED) + 0 (STANDING)  |
| 11)       | 2206WA2206W900047517 - MANDINI TAXI RANK TO NONGOMA   |                                    |  |
|           | FROM MANDINI TAXI RANK USE THE OUTWARDS ROUTES AS STAT<br>BECOMING KING DINIZULU HIGHWAY IN ULUNDI WHICH CHANGES<br>THEN IN NONGOMA STILL ALONG THE SAME ROUTE TURN LEFT IN<br>REVERSE ROUTE.   | BACK TO R66 AF                     | TER PASSING ULUNDI,  |
|           | FROM NONGOMA TAXI RANK TURN RIGHT INTO R66 THEN PROCEE  | ED STRAIGHT TO                     | THE STARTING POINT USING THE SAME FORWARD ROUTE.   |
| 12.2      | 2206WA2202H110047518 - MANDINI TO EMPANGENI   |                                    |  |
|           | FROM MANDINI TAXI RANK EITHER DRIVE ALONG ROAD NO.P459 T<br>NO.P459 BECOMING WHITE STREET AT ISITHEBE AND PROCEED A<br>BECOMES GRANTHAM HIGHWAY THEN TURN RIGHT TOWARDS FO<br>INTO A DRIVE-WAY WHICH LEADS TO EMPANGENI TAXI RANK A AN                                  | LONG AS DETAIL                     | ED ABOVE IN ROUTE 2 TOWARDS R102,AT EMPANGENI R102<br>IRCLE THEN LEFT AND DRIVE ALONG TANNER ROAD THEN RIGHT |
|           | REVERSE ROUTE.  |                                    |  |
|           | FROM EMPANGENI TAXI RANK JOIN TANNER ROAD THEN TURN LE  |                                    | TO FOURTH AVENUE CIRCLE AND PROCEED ALONG R102, USE  |
| 12.3      | THE SAME FORWARD ROUTE TO DRIVE BACK TO THE STARTING P<br>2206WA1205GJ10047523 - MANDINI TO STANGER   | OINT.                              |  |
| 12.0      | FROM MANDINI TAXI RANK MAKE USE OF OUTWARD ROUTES AS D<br>BLYTHEDALE BEACH IN STANGER TURN RIGHT INTO LINK STREET<br>RANK. RETURN USING THE SAME ROUTE  |                                    |  |
| 12.4      | 2206WA2100DX10047487 - MANDINI TAXI RANK TO MELMOTH TAXI<br>FROM MANDINI TAXI RANK USE THE OUTWARD ROUTES AS STATE<br>STREET TURN RIGHT INTO VICTORIA STREET AND THEN TURN LEI  | ED IN ROUTE 2 AE                   |  |
|           | FROM MELMOTH TAXI RANK TURN RIGHT INTO VICTORIA STREET<br>BACKWARDS TO THE STARTING POINT USING THE SAME FORWAR   |                                    | PIET RETIEF STREET BECOMING R66 PROCEED ALONG  |
| 12.5      | 2206WA22076I10047489 - MANDINI TAXI RANK TO ULUNDI TAXI RAN<br>FROM MANDINI TAXI RANK USE THE OUTWARD ROUTES AS STATE<br>INTO KING DINIZULU HIGHWAY IN ULUNDI TURN RIGHT INTO PRINC   | IK<br>ED IN ROUTE 2 AE             |  |
|           | REVERSE ROUTE.<br>FROM ULUNDI TAXI RANK TURN RIGHT INTO PRINCESS MAGOGO S<br>BACKWARDS ALONG THE SAME FORWARD ROUTE.  | STREET THEN LE                     | FT INTO KING DINIZULU HIGHWAY BECOMING R66 THEN DRIVE  |
| 12.6      | 2206WA22071T10047514 - MANDINI TO ESHOWE  |                                    |  |
|           | FROM MANDINI TAXI RANK TURN LEFT INTO ROAD NO.P459 BECOM<br>ALSO CHANGES INTO ROAD NO.P265, PROCEED ALONG AND TURN<br>PROCEED ALONG R66, TURN LEFT INTO ROAD NO.P323 BECOMING<br>OSBORNE ROAD AND INTO A ROAD WHICH LEADS TO ESHOWE TA                                  | N LEFT AND JOIN<br>G JOHN ROSS HIG | R102.TURN LEFT AND   |
|           | ALTERNATIVE ROUTE:<br>FROM MANDINI TAXI RANK TURN RIGHT INTO ROAD NO.459 TURN<br>STRAIGHT AND TURN LEFT INTO R102 THEN DRIVE ALONG AS STA   |                                    |  |
|           | ALTERNATIVELY:<br>DRIVE ALONG ROAD NO.258 AND TURN LEFT INTO N2 FREE WAY T<br>AND PROCEED ALONG R66 THEN LEFT TURN INTO KANGELA ROAD<br>BUTHELEZI DRIVE AND LEFT INTO OSBORNE ROAD THEN RIGHT IN<br>TAXI RANK.  | D AND LEFT TURI                    | N IN TO MANGOSUTHU   |
|           | REVERSE ROUTE:<br>FROM ESHOWE TAXI RANK TURN LEFT INTO MAIN ROAD THEN RIG<br>BACKWARDS USING THE SAME FORWARD ROUTE OR FROM JOHN<br>MANGOSUTHU BUTHELEZI DRIVE AND RIGHT INTO KANGELA ROAD<br>ROUTE.  | I ROSS HIGHWAY                     | PROCEED INTO OSBORNE ROAD, THEN RIGHT INTO   |
| 12.7      | 2206WA2206W900047516 - MANDINI TAXI RANK TO MTUBATUBA TA<br>FROM MANDINI TAXI RANK USE THE OUTWARD ROUTES MENTION<br>ALONG N2 FREE WAY. DRIVE ALONG N2 AND AFTER PASSING KWA<br>THEN TURN LEFT INTO RIVERVIEW ROAD AND THEN RIGHT INTO II<br>STRAIGHT TO THE TAXI RANK. | ED IN ROUTE 2 A<br>AMSANE TOWNS    | HIP TURN RIGHT INTO ROAD NO.P237/ R618 PROCEED ALONG   |
|           | RETURN ROUTE<br>FROM MTUBATUBA TAXI RANK DRIVE ALONG INKOSI MTUBATUBA<br>THE SAME FORWARD ROUTE.  | ROAD THE TURN                      | LEFT INTO INYATHI ROAD AND THEN DRIVE BACKWARDS USING  |



transport Department: Transport Province of KwaZulu-Natal GAZETTE

LGKZNG48-2023-MAR REGION: ALL

| 12.8  | 2206WA2207XJ10047520 - MANDINI TAXI RANK TO EMPANGENI TAXI RANK<br>FROM MANDINI TAXI RANK TO EMPANGENI TAXI RANK, TURN RIGHT FROM MANDINI ROBOT, TURN LEFT INTO R102 (N2), TURN RIGHT USING TANNER<br>ROAD TO EMPANGENI TAXI RANK DROP OFF AND PICK UP AT THE RANK, BACK TO MANDINI USING THE SAME ROUTE   |
|-------|--|
| 12.9  | 2206WA22074410047527 - MANDINI TAXI RANK TO MKUZE TAXI RANK<br>FROM MANDINI TAXI RANK MAKE USE OF OUTWARDS ROUTES AS DETAILED IN ROUTES 8 & 9 ABOVE, THEN ALONG R102 PROCEED ALONG AS<br>STATED IN ROUTE 14 ABOVE AND ARRIVE AT MKUZE TAXI RANK.   |
| 12.10 | KZNNRCBC601NS110596 - MANDENI TO REDHILL   |
|       | FROM MANDENI TAXI RANK LEFT TO P459, RIGHT TO NKONJANE ROAD, RIGHT TO MAFUNDA ROAD, LEFT TO BAMBANANI ROAD, LEFT TO INSIMBA<br>ROAD, LEFT TO INVUBU ROAD, RIGHT TO ROAD 55, LEFT TO NEMBE ROAD, INTO P459, RIGHT TO MANDENI TAXI RANK.<br>NOTE: TO ALL ROADS THAT HAVE BEEN MENTIONED ABOVE ARE LOCAL OPERATION, THERE IS PICKING AND SETTING DOWN OF PASSENGERS<br>UNTIL REACHING MANDENI TAXI RANK.  |
| 12.11 | 196RCN8500T516 - MANDINI TO VUTHA<br>FROM MANDENI TAXI RANK LEFT TO P 459, LEFT TO UNNAMED ROAD AND RETURN ON AN UNNAMED ROAD, TURN RIGHT TO P459 PASS ISITHEBE<br>CLINIC .PASS NYONI UNTIL REACHING VUTHA AND RETURN BACK WITH P459 TO MANDENI TAXI RANK.<br>NOTE: TO ALL ROADS THAT HAVE BEEN MENTIONED ABOVE ARE LOCAL OPERATION, THERE IS PICKING AND SETTING DOWN OF PASSENGERS<br>UNTIL REACHING MANDENI TAXI RANK.  |
| 12.12 | 196RCN8500T532 - MANDENI TO KWATASI<br>FROM MANDENI TAXI RANK RIGHT TO P459, AND RIGHT TO ROAD 258, RIGHT TO UNNAMED ROAD AND REACH INDIAN VILLAGE, RETURN TO<br>UNNAMED ROAD LEFT TO P458 LEFT TO P569 AND RETURN TO MANDENI TAXI RANK ON THE SAME ROUTE.<br>NOTE: TO ALL ROADS THATHAVE BEEN MENTIONED ABOVE ARE LOCAL OPERATION, THERE IS PICKING AND SETTING DOWN OF PASSENGERS UNTIL<br>REACHING MANDENITAXI RANK.  |
| 12.13 | 196RCN8500T508 - MANDINI TO OTHINI<br>FROM MANDENI TAXI RANK TURNS LEFT TO P 459, RIGHT TO UNNAMED ROAD, UNTIL REACHING KHENANA, AND RETURN ON THE UNNAMED ROAD,<br>LEFT TO P459 AND THEN TURN RIGHT AND IMMEDIATE LEFT TO MANDENI TAXI RANK.<br>NOTE: TO ALL ROADS THAT HAVE BEEN MENTIONED ABOVE ARE LOCAL OPERATION, THERE IS PICKING AND SETTING DOWN OF PASSENGERS<br>UNTIL REACHING MANDENI TAXI RANK.   |
| 12.14 | 196RCN8500T596 - MANDINI TO IRELAND STREET<br>FROM MANDENI TAXI RANK LEFT TO P459 LEFT TO NKONJANE STREET, RIGHT TO MAFUNDA STREET, LEFT TO BAMBANANI STREET, RIGHT TO<br>SALVESH ROAD, LEFT TO UMVEWVE, RIGHT TO IMBILA ROAD, LEFT TO SIYAKHULA ROAD, RIGHT TO ROAD 67, RIGHT TO NDUMO ROAD, LEFT TO<br>ROAD 61, LEFT TO PHUMULA ROAD AND RETURN ON THE SAME ROUTE TO MANDENI TAXI RANK.<br>NOTE: TO ALL ROADS THAT HAVE BEEN MENTIONED ABOVE ARE LOCAL OPERATION, THERE IS PICKING AND SETTING DOWN OF PASSENGERS<br>UNTIL REACHING MANDENI TAXI RANK.                 |
| 12.15 | 196RCN8500T548 - MANDINI TO MASOMONCO<br>FROM MANDENI TAXI RANK LEFT TO P459, LEFT TO MASOMONCO ROAD, PASS ZITHULELE STORE RIGHT TO P459 AND RIGHT TO MANDENI TAXI<br>RANK.<br>NOTE: TO ALL ROADS THAT HAVE BEEN MENTIONED ABOVE ARE LOCAL OPERATION, THERE IS PICKING AND SETTING DOWN OF PASSENGERS<br>UNTIL REACHING MANDENI TAXI RANK.   |
| 12.16 | 196RCN8500T564 - MANDINI TO WHITE CITY<br>FROM MANDENI TAXI RANK LEFT TO P459 LEFT TO LNKONJANE ROAD, RIGHT TO MAFUNDA ROAD, LEFT TO NEMBE ROAD, RIGHT TO PHUMULA<br>ROAD, RIGHT TO MALANDELA ROAD INTO P459 AND TURN RIGHT TO MANDENI TAXI RANK.<br>NOTE: TO ALL ROADS THAT HAVE BEEN MENTIONED ABOVE ARE LOCAL OPERATION, THERE IS PICKING AND SETTING DOWN OF PASSENGERS<br>UNTIL REACHING MANDENITAXI RANK.  |
| 12.17 | 196RCN8500T572 - MANDINI TO CHAPPIES<br>FROM MANDENI TAXI RANK LEFT TO P459, LEFT TO NKONJANE ROAD, RIGHT TO MAFUNDA ROAD, LEFT TO NEMBE ROAD, LEFT TO MASAKHANE<br>ROAD LEFT TO ROAD R116, LEFT TO, GCUMASHE ROAD, RIGHT TO INTSHE ROAD, RIGHT TO MABHENGWANE ROAD, LEFT TO MASAKHANE ROAD,<br>LEFT TO ROAD 92, RIGHT TO EKUTHULENI ROAD. LEFT TO MASAKHANE ROAD, INTO P459 AND RIGHT TO MANDENI TAXI RANK<br>NOTE: TO ALL ROADS THAT HAVEBEEN MENTIONED ABOVE ARE LOCAL OPERATION, THERE IS PICKING AND SETTING DOWN OF PASSENGERS UNTIL<br>REACHING MANDENITAXI RANK. |

|      |   | <b>transport</b><br>Department:<br>Transport<br><b>Province of KwaZulu-Natal</b>  |  | GAZETTE<br>LGKZNG48-2023-MAR<br>REGION: ALL   |
|------|---|---|--|---|
| 1)   | Application Nun   | nber: APP0151381  | 2)   | Gazette Number: LGKZNG48-2023-MAR   |
| 3)   | Applicant: M GC<br>ID NO. 70052352<br>Association: UN   |   | 4)   | Applicant Address:<br>37 JACARANDA AVENUE<br>ROSEWEATH<br>UMKOMAAS<br>4170  |
| 5)   | Existing Licence<br>ID NO. NOT APF  | 9 Holder: NOT APPLICABLE<br>2LICABLE  | 6)   | Existing Licence Holder Address:<br>NOT APPLICABLE  |
| 7)   | Type of applicat  | ion: NEW OPERATING LICENCE  | 8)   | Operating Licence Number: LGKZN1103000566   |
| 9)   | Vehicle Type: M   | INIBUS TAXI   | 10)  | 1 X 9-16 (SEATED) + 0 (STANDING)  |
| 11)  | Region: NINGIZ  | MU 1  |  |   |
| 12.1 | DEPART FROM I<br>STREET. TURN I<br>R102 IS CLANST<br>LEFT ONTO SCO<br>HOSPITAL DROF<br>TURN AROUND<br>HOSPITAL RANK               | LEFT ONTO MOODIE STREET, TURN RIGHT ONTO RC<br>ALL CARAVAN PARK 2ST DROP OFF AND PICK UP PC<br>)TTBURGH-AIRTH ROAD, DROP OFF AT TAXI RANK (2)<br>9 OFF AT INTERSECTION OF R102 AND MARGATE AV<br>AND REJOIN R612 TO UMZINTO. DROP OFF AT UMZIN  | NALD NORRIS I<br>DINT ON R102 IS<br>N AIRTH ROAD.<br>ENUE, TURN LE<br>NTO TAXI RANK              | EET AND BARROW STREET, TURN LEFT ONTO REYNOLDS<br>DRIVE. TURN LEFT ONTO R102 DROP OFF AND PICK UP POINT ON<br>CROCWORLD. DROP OFF AT RENISHAW STATION ON R102 TURN<br>TURN AROUND AND REJOIN R102 DROP OFF AT GJ CROOKES<br>FT ONTO R612. DROP OFF AT RAILWAY STATION - PARK RYNIE<br>TURN AROUND AND REJOIN R612 THEN R102 TO G.J. CROOKES<br>RANK VIA R102, ROLAND NORRIS DRIVE, MOODIE STREET,   |
| 12.2 | DEPART FROM I<br>STREET. DROP<br>ASHFIELD SHOF<br>RIGHT AT ROSE<br>AVENUE. TURN<br>SCHOOL. DROP<br>STORE, DROP P<br>UP AT RANK AT | OFF AND PICK UP OPPOSITE FONTANA FACTORY, D<br>'PING CENTRE. DROP OFF AND PICK UP AT HIGHWA<br>SNEATH T - JUCTION, DROP OFF AND PICK UP AT GA<br>AROUND AND PROCEED SOUTH ON OLD MAIN ROAD<br>OFF AND PICK UP AT ARENA FACTORY, DROP OFF<br>FF AND PICK UP AT CULUS STOP. DROP OFF AND PI | ROP OFF AND P<br>Y PANELBEATE<br>RDENIA STREE<br>TO AMAHLONG<br>AND PICK UP AT<br>ICK UP AT NOBA | RSON AND BARROW STREET PROCEED WEST ON MCLEAN<br>ICK UP AT NAIDOOVILLE TOWNSHIP, DROP OFF AND PICK UP AT<br>RS, DROP OFF AND PICK UP AT ROSENEATH HEIGHTS. TURN<br>T. DROP OFF AND PICK UP AT ALLYS GARAGE ON CALENDULA<br>SWA, DROP OFF AND PICK UP AT UMKOMAAS SECONDARY<br>GUWAYETHUS STOP. DROP OFF AND PICK UP AT WILLOW GLEN<br>INTU, DROP OFF AND PICK UP AT MTOMBENI. DROP OFF AND PICK<br>RANK VIA ROSENEATH AND CRAIGIEBURN PICKING AND |
| 12.3 | FROM UMKOMA<br>RIGHT ON CALE<br>UP AT ALLYS GA<br>SANTA ROSA TO   | NDULA AVENUE, DROP OFF AND PICK UP AT MOODI<br>ARAGE, DROP OFF AND PICK UP AT NEW HAVEN, DR<br>DWNSHIP, TURN RIGHT ONTO NEWTANIA ROAD. TUR  | EY SPAR, DROM<br>OP OFF AND PIC<br>N RIGHT ONTO  | RROW STREET AND DRIVE WEST ON MCLEAN STREET. TURN<br>P OFF AND PICK UP AT MUNICIPAL OFFICES. DROP OFF AND PICK<br>CK UP AT MIDNIGHT CAFÉ. TURN AROUND AND PROCEED TO<br>SALEX ROAD, TURN RIGHT ONTO IBIZA ROAD. RANK AT<br>PICKING AND DROPPING AT ALL THE STOPS ON THE FORWARD   |

| ×.   |  | tuononout  |  | 0 A 25775  |
|------|--|--|--|--|
| 2    |  | transport  |  | GAZETTE  |
| 9    |  | Department:<br>Transport   |  | LGKZNG48-2023-MAR  |
| ~    | Allowing State   | Province of KwaZulu-Natal  |  | REGION: ALL  |
| 1)   | Application Nur  | nber: APP0151385   | 2)   | Gazette Number: LGKZNG48-2023-MAR  |
| 3)   | Applicant: BD M<br>ID NO. 77111159<br>Association: UN  |  | 4)   | Applicant Address:<br>P O BOX 841<br>UMZIMKHULU<br>3297  |
| 5)   | Existing Licence<br>ID NO. NOT APP   | e Holder: NOT APPLICABLE<br>PLICABLE   | 6)   | Existing Licence Holder Address:<br>NOT APPLICABLE   |
| 7)   | Type of applicat   | tion: NEW OPERATING LICENCE  | 8)   | Operating Licence Number: NOTAVAILABLE   |
| 9)   | Vehicle Type: M  | INIBUS   | 10)  | 1 X 15 (SEATED) + 0 (STANDING)   |
| 11)  | Region: HARRY  | GWALA  |  |  |
| 12.1 | CLYDESDALE P<br>RIGHT TO RIET<br>TURN LEFT AT N  | ROCEED AND PASS IBISI TOWNSHIP PROCEED AND PA<br>/LEI TAXI RANK AND HOSPITAL THERE ARE DROP-OFF A  | SS RIETVLEI<br>ND PICK-UP<br>) AND TURN  | IMKULU TAXI RANK TURN RIGHT JOIN R56 PROCEED AND PASS<br>I SECONDARY SENIOR SECONDARY SCHOOL PROCEED AND TURN<br>S RETURN BACK AND TURN RIGHT JOIN R56 PROCEED ABND<br>RIGHT JOIN MARCHISON STREET AND CROSS MASGRAVE<br>ID RETURN ON THE SAME ROUTE.  |
| 12.2 | PROCEED AND  | 047056 - FROM UMZIMKULU TAXI RANK TURN RIGHT JO<br>PASS RIETVLEI LOCATION PROCEED AND PASS NGQUN<br>JOIN HOPE STREET TURN RIGHT JOIN DOWER STREET  | /ARHENI JU   | ICEED PASS CLYDSDALE J.S.S. PROCEED AND PASS IBISI/ SHIP<br>CTION PROCEED AND TURN RIGHT JOIN R56, PASS WIMPY<br>D TAXI RANK AND RETURN ON THE SAME ROUTE.   |
| 12.3 | FROM UMZIMKL<br>TURN RIGHT JO  |  | CEED AND 1   | AND PASS IBISI TOWNSHIP, RIETVLEI LOCATION PROCEED AND<br>FURN LEFT JOIN R56 PASS CEDAVILLE PROCEED AND TURN RIGHT<br>FE.  |
| 12.4 | 3100LL22068T10   | 047952 - UMZIMKULU - PIETERMARITZBURG  |  |  |
|      | JOIN ALEXANDE  |  | ROCEED TU  | ASS RICHMOND PROCEED AND PASS THORNVILLE PROCEED AND<br>RN RIGHT JOIN LANGALIBALELE STREET PROCEED TURN LEFT<br>FURN ON THE SAME ROUTE.  |
| 12.5 | UMZIMKHULU TA<br>N3 PASS CAMPE<br>ROAD PROCEED   | ERDOWN PASS MARIAN HILL TOLL PLAZA PROCEED AND   | O TURN LEFT<br>AND TURN  | OND PROCEED AND TURN RIGHT JOIN UMLAAS ROAD AND JOIN<br>I TO M1 RICHMOND ROAD OFF RAMP TURN LEFT TO RICHMOND<br>RIGHT TO CROMPTON ROAD TURN LEFT TO M13 PROCEED AND<br>D AND TURN TO DURBAN THEATRE LANE TAXI RANK.  |
|      | JOIN N3 TAKE M   | I13 OFF RAMP PROCEED ON M13 TURN LEFT TO M31 OL<br>DIN N3 PROCEED TURN RIGHT TO BEREA ROAD JOIN WE   | D MAIN ROA   | R56 PASS IXOPO,PASS RICHMOND TURN RIGHT TO UMLAAS ROAD<br>D (DROP OFF PROCEED AND TURN RIGHT TO CROMPTON TURN<br>AND TURN LEFT TO BROOK ROAD AND TURN RIGHT TO DURBAN  |
|      |  | SS CAMPER DOWN TURN LEFT TO UMLAAS ROAD TURN   |  | TO RUSSELL STREET TURN LEFT TO PINE STREET JOIN N3 PASS<br>56 PASS RICHMOND PASS IXOPO PROCEED TURN RIGHT TO   |
| 12.6 | 3100LL3100LI10   | 047063 - UMZIMKULU - UMTATA  |  |  |
|      | RIETVLEI LOCAT   | TION AND HOSPITAL PROCEED AND TURN LEFT JOIN N2  | PASS MT. A   | N PROCEED AND PASS IBISI LOCATION PROCEED AND PASS<br>YLIFF PASS MT. FRERE. THERE ARE DROP OFFS, PASS QUMBU.<br>RTH CREST CROSS UMTATA BRIDGE PROCEED AND TURN RIGHT.<br>ITE.  |
| 12.7 | 3100LL3100LL00   | 047956 - UMZIMKULU - RIETVLEI  |  |  |
|      | PICK-UPS PASS<br>KWAZULU AND<br>MATUGULU BRII<br>& PICK-UPS) PF<br>PICKUPS) PROC<br>& PICK-UPS) PR | STRAL HOEK BRANCH (DROP-OFF & PICK-UPS) PROCES<br>SLOVAS (DROP-OFFS & PICK-UPS) PROCESS TO DUZE &<br>DGE, TO MLOZANA (DROP-OFFS &PICK-UPS) PROCEED &<br>ROCEED & CROSS ELUCINGWENI BRIDGE TO KOKSHILL<br>SEED TO KWANKOSI STOP (DROP-OFFS & PICK-UPS) PR | ED TO ELUTI<br>& S.DAMOYI<br>AND CROSS<br>STOP (DROF<br>OCESS & PA<br>S. PROCEEL | SDALE PASS MABHOLIDI BRANCH AND THERE ARE DROP-OFFS &<br>HUMENI THERE ARE (DROP-OFFS & PICK UPS) PROCESS TO<br>THERE ARE (DROP-OFFS & PICK-UPS) PROCEED AND CROSS<br>IBISI LOCATION TO ESIMPINTSHWENI & ESIHLAHLENI (DROP-OFFS<br>2-OFF & PICKUPS) PROCEED TO KWANKOSI STOP (DROP-OFF &<br>SS GRAVE YARD TO PHOLAPAKI & MAHOBE BRANCH (DROP-OFFS<br>) AND CROSS DONKERHOEK BRIDGE & PASS BRIDGE PASS |
| 12.8 | HOPEWELL BRA<br>TAXI RANK AND  |  |  | CEED AND PASS CARISBROOK STATION PROCEED AND PASS AND<br>CCHOOL PROCEED AND PASS KFC AND TURN RIGHT TO IXOPO   |

| 2         |   | transport<br>Department:   |  | GAZETTE<br>LGKZNG48-2023-MAR   |
|-----------|---|--|--|--|
| 4         |   | Transport<br>Province of KwaZulu-Natal   |  | REGION: ALL  |
| 1)        | Application Num   | <b>ber:</b> APP0151388   | 2)   | Gazette Number: LGKZNG48-2023-MAR  |
| 3)        | Applicant: MW 0<br>ID NO. 54072353                                  | WELE   | 4)   | Applicant Address:<br>PO BOX 22008<br>HARDING<br>KWA-ZULU NATAL  |
| 5)        | Existing Licence<br>ID NO. NOT APP                                  | Holder: NOT APPLICABLE<br>LICABLE  | 6)   | 4680<br>Existing Licence Holder Address:<br>NOT APPLICABLE   |
| 7)        | Type of applicat  | ion: NEW OPERATING LICENCE   | 8)   | Operating Licence Number: LGKZN1003000310  |
| 9)<br>11) | Vehicle Type: M<br>Region: UGU-OC                                   |  | 10)  | 1 X 13 (SEATED) + 0 (STANDING)   |
| 11)       |   | 052013 - HARDING TAXI RANK TO WEZA SAWMILL.  |  |  |
|           | FROM APPROVE<br>STREET UNTIL Y                                      | D TAXI RANK IN HARDING TURN LEFT TO FIELD ST<br>OU APPROACH THE LIVINGSTONE / HAWKINS STR<br>G N2 AND TURN LEFT (WEZA ROAD) INTO APPROV  | REET UPON REA  | ACHING THE INTERSECTION, TURN LEFT INTO LIVINGSTONE<br>ION; TURN RIGHT INTO HAWKINS STREET LEADING TO N2.<br>I SAWMILL. OFFLOAD, LOAD AND RETURN ALONG THE FORWARD   |
| 12.2      | 22026D21004R10  | 052004 - HARDING TAXI RANK TO DURBAN.  |  |  |
|           | UNTIL APPROAC<br>AND TURN TO TI<br>ROAD, TURN RIC<br>(OFFLOAD & LO/ | HING LIVINGSTONE / HAWKINS STREET INTERSEC<br>HE RIGHT (EAST) PROCEED AND TURN LEFT INTO<br>HT TO OLD MAIN ROAD (TE HUIS), TURN RIGHT T(<br>AD), (SWINTON ROAD), PROCEED TO N2 UNTIL YO<br>I STREET, WARWICK AVENUE, OLD DUTCH ROAD, | TION, TURN RIG<br>JOYNER ROAD, 1<br>D MOBENI ROAD<br>U JOIN SMITH ST | G THE INTERSECTION, TURN LEFT INTO LIVINGSTONE STREET<br>HT INTO HAWKINS STREET LEADING TO N2. PROCEED ALONG N2<br>FURN LEFT INTO PROSPECTON ROAD, TURN RIGHT TO WILCOX<br>JOIN HIMALAYAS ROAD (PENDLEBURY ROAD), TO RANK 59A<br>REET, WARWICK AVENUE, OLD DUTCH ROAD, CENTENARY UNTIL<br>FIL YOU REACH RANK B. OFFLOAD, LOAD AND RETURN ALONG THE |
| 12.3      | 22026D22026D00  | 052007 - HARDING TAXI RANK TO IZINGOLWENI.   |  |  |
|           | STREET UNTIL Y<br>PROCEED ALON                                      | OU APPROACH THE LIVINGSTONE / HAWKINS STR  | EET INTERSECT  | REACHING THE INTERSECTION YOU TURN LEFT INTO LIVINGSTONE<br>ION; TURN RIGHT INTO HAWKINS STREET LEADING TO N2.<br>TO THE RIGHT INTO APPROVED TAXI RANK IN IZINGOLWENI.   |
| 12.4      | 22026D22068T10  | 052008 - HARDING TAXI RANK TO PIETERMARITZB  | URG.   |  |
|           | APPROACHING <sup>-</sup><br>LEFT (WEST) PR<br>PIETERMARITZB         | THE LIVINGSTONE / HAWKINS STREET INTERSECT<br>OCEED UNTIL TURNING RIGHT TO R56. PROCEED  | ION AND TURN R<br>ALONG R56 AND<br>TURN LEFT INT(                    | O COMMERCIAL ROAD UNTIL JOINING LONGMARKET STREET INTO   |
|           |   | AT MZIMKHULU, IXOPO AND RICHMOND.  |  |  |
| 12.5      | FROM APPROVE<br>STREET UNTIL Y<br>PROCEED ALON                      | OU APPROACH THE LIVINGSTONE / HAWKINS STR  | EET INTERSECT  | EACHING THE INTERSECTION, TURN LEFT INTO LIVINGSTONE<br>ION TURN RIGHT INTO HAWKINS STREET LEADING TO N2.<br>DVED TAXI RANK IN KOKSTAD TAXI RANK OFFLOAD, LOAD AND   |
| 12.6      |   | 052010 - HARDING TAXI RANK TO EGUGWINI.  |  |  |
|           | STREET UNTIL A<br>PROCEED ALON                                      | PPROACHING THE LIVINGSTONE / HAWKINS STRE  | ET INTERSECTIO   | ACHING THE INTERSECTION, TURN LEFT INTO LIVINGSTONE<br>DN; TURN RIGHT INTO HAWKINS STREET LEADING TO N2.<br>E LEFT TO UMZIMKULU ROAD AND PROCEED INTO APPROVED<br>JTE IN REVERSE.  |
| 12.7      | 22026D22026D00  | 052014 - HARDING TAXI RANK TO KWA MBOTHO.  |  |  |
|           | STREET UNTIL A  | PPROACHING THE LIVINGSTONE / HAWKINS STRE<br>IURN RIGHT (EAST), PROCEED INTO APPROVED T.   | ET INTERSECTIO   | ACHING THE INTERSECTION TURN LEFT INTO LIVINGSTONE<br>NN, TURN RIGHT INTO HAWKINS STREET LEADING TO N2. PROCEEL<br>AMBOTHO. OFFLOAD, LOAD AND RETURN ALONG THE FORWARD   |
| 12.8      | 22026D22026D00  | 052016 - HARDING TAXI RANK TO NYUSWA.  |  |  |
|           | STREET UNTIL Y  | OU APPROACH THE LIVINGSTONE / HAWKINS STR<br>G N2 AND TURN RIGHT (EAST), PROCEED INTO AP   | EET INTERSECT  | ACHING THE INTERSECTION, YOU TURN LEFT INTO LIVINGSTONE<br>ION; TURN RIGHT INTO HAWKINS STREET LEADING TO N2.<br>ANK IN NYUSWA. OFFLOAD, LOAD AND RETURN ALONG THE   |
| 12.9      | 22026D22067A10  | 052006 - HARDING TO PORT SHEPSTONE   |  |  |
|           | UNTIL APPROAC   | HING THE LIVINGSTONE / HAWKINS STREET INTEF<br>N TO THE RIGHT (EAST) AND PROCEED TO APPRO  | RSECTION, AND 1  | NG THE INTERSECTION, TURN LEFT INTO LIVINGSTONE STREET<br>TURN RIGHT INTO HAWKINS STREET LEADING TO N2. PROCEED<br>N PORT SHEPSTONE. OFFLOAD, LOAD AND RETURN ALONG THE  |
| 12.10     | FROM APPROVE  | PPROACHING THE LIVINGSTONE / HAWKINS STRE<br>TURN LEFT (WEST) PROCEEDS INTO APPROVED T   | ET INTERSECTIO   | ACHING THE INTERSECTION, YOU TURN LEFT INTO LIVINGSTONE<br>DN; TURN RIGHT INTO HAWKINS STREET LEADING TO N2. PROCEEL<br>WEZI (WEZA ROAD). OFFLOAD, LOAD AND RETURN ALONG THE   |

|       |  | <b>transport</b> Department: Transport Province of KwaZulu-Natal        |  | GAZETTE<br>LGKZNG48-2023-MAR<br>REGION: ALL  |
|-------|--|---|--|--|
| 12.11 | FROM APPROVE                                     | APPROACHING LIVINGSTONE / HAWKINS<br>TURN RIGHT (EAST), PROCEED INTO AP | O FIELD STREET UPON REACHING THE INTER<br>STREET INTERSECTION, TURN RIGHT INTO H<br>PROVED TAXI RANK IN SANTOMBE. OFFLOAD  | AWKINS STREET LEADING TO N2. PROCEED   |
| 12.12 | FROM APPROVE<br>STREET UNTIL A<br>ALONG N2 AND   | APPROACHING THE LIVINGSTONE/HAWK  | U JOIN R56 (MANUBER) AND TURN RIGHT AND  | O HAWKINS STREET LEADING TO N2. PROCEED  |
| 12.13 | FROM APPROVE<br>STREET UNTIL Y<br>PROCEED ALON   | YOU APPROACH THE LIVINGSTONE / HAV                                      | WKINS STREET INTERSECTION; TURN RIGHT II<br>NTIL YOU TURN TO THE RIGHT AT SINGISI RO/  | SECTION, YOU TURN LEFT INTO LIVINGSTONE<br>NTO HAWKINS STREET LEADING TO N2.<br>AD AND PROCEED INTO APPROVED TAXI RANK       |
| 12.14 | FROM APPROVE<br>UNTIL APPROAC<br>STREET TURN I   | CHING THE LIVINGSTONE / HAWKINS STR<br>LEFT AND PROCEED ALONG BIZANA RO | O FIELD STREET UPON REACHING THE INTER<br>REET INTERSECTION, TURN RIGHT INTO HAWI<br>AD UNTIL YOU TURN TO THE LEFT TO KWA-GO<br>LONG THE FORWARD ROUTE IN REVERSE. | KINS STREET LEADING TO N2. AT HAWKINS  |
| 12.15 | FROM APPROVE<br>LEFT INTO LIVIN<br>ROAD UNTIL YO | IGSTONE STREET UNTIL YOU APPROAC  |  | NE / FIELD STREET INTERSECTION, YOU TURN<br>TURN TO THE LEFT AND PROCEED WITH BIZANA<br>RANK. OFFLOAD, LOAD AND RETURN ALONG |
| 12.16 | FROM APPROVE<br>STREET UNTIL A<br>PROCEED ALON   | APPROACHING THE LIVINGSTONE / HAW                                       | O FIELD STREET UPON REACHING THE INTER<br>KINS STREET INTERSECTION; AND TURN RIG<br>D UNTIL TURNING TO THE LEFT (WEZA ROAD)<br>NG THE FORWARD ROUTE IN REVERSE.    |  |

| 2       |  | transport<br>Department:<br>Transport<br>Province of KwaZulu-Natal  |   | GAZETTE<br>LGKZNG48-2023-MAR<br>REGION: ALL   |
|---------|--|---|---|---|
|         | And Ling Shine   |   |   |   |
| )<br>;) | Applicant: KA N<br>ID NO. 46010112   |   | 2)<br>4)<br>TERS)   | Gazette Number: LGKZNG48-2023-MAR<br>Applicant Address:<br>P.O BOX 85<br>PAULPIETERSBURG  |
| 5)      | Existing Licenc<br>ID NO. NOT APP  | e Holder: NOT APPLICABLE<br>PLICABLE  | 6)  | 3180<br>Existing Licence Holder Address:<br>NOT APPLICABLE  |
| 7)      | Type of applicat   | tion: NEW OPERATING LICENCE   | 8)  | Operating Licence Number: LGKZN0303001055   |
| ,<br>)) | Vehicle Type: N  | INIBUS  | 10)   | 1 X 15 (SEATED) + 0 (STANDING)  |
| 11)     | Region: UTHUK  |   |   |   |
| 12.1    | FROM APPROVI   | EET, TURN LEFT STRAIGHT TO KRUGER STREE   | TAXI IN PAULPIETTER   | SBURG FROM LUNERBURG TO JOIN MARK STREET, TURN RIGH<br>HE RANK, DROP AND PICK PASSENGERS.   |
| 12.2    | FROM APPROV  | 0052998 - LUTHILUNYE TO PAULPIETERSBURG<br>ED TAXI RANK AT LUNTHILUNYE TO APPROVED<br>LE STREET, TURN LEFT STRAIGHT TO KRUGER   |   | PIETTERSBURG FROM LUTHILUNYE TO JOIN MARK STREET, TUR<br>INTO THE RANK,   |
| 12.3    | FROM PAULPIE<br>STREET, JOIN R<br>PASSENGERS, S  | 33, STRAIGHT ON WITH R33, TURN RIGHT TO R   | TURN RIGHT TO JOUE<br>34, PASS OSIZWENI,  | ERT STREET, TURN RIGHT TO KERK STREET, TURN LEFT TO HIC<br>AND DROP PASSENGERS, PASS MADADENI AND DROP<br>'REET AND TURN RIGHT WITH ALLEN STREET, STRAIGHT TO   |
| 12.4    | FROM PAULPIE<br>LEFT TO HIGH S<br>PASSENGERS, I<br>STRAIGHT INTO<br>PASSENGERS, I<br>AND R102, PAS   | TREET TO JOIN R33, PASS STILWATER, STRAK<br>PASS TUGELA FERRY TAXI RANK AND DROP PA<br>THE RANK AND DROP PASSENGERS PASS CO<br>PASS PIETERMARITZBURG AND DROP PASSEN  | GHT INTO R33 TO DU<br>ASSENGERS, PASS C<br>LENSO STREET INTO<br>IGERS, PASS MARIAN  | SHT TO JOUBERT STREET, TURN RIGHT TO KERK STREET, TURN<br>NDEE, TURN RIGHT INTO R33, PASS POMEROY AND DROP<br>OLENSO ROAD INTO R74, TURN LEFT R33 INTO COKEY STREET,<br>R74, TURN LEFT R33, THROUGH TO NEW HANOVER AND DROP<br>HILL TOLL PLAZA, INTO N3, STRAIGHT TO DURBAN PASS N3 OR<br>GENI ROAD, INTO R102, STRAIGHT INTO FYNN STREET, THROUG   |
| 12.5    | FROM PAULPIE'<br>R33, PIET RETIE<br>PASSENGERS, J.<br>TURN LEFT INT<br>STREET, RIGHT<br>INTO DANWAL S<br>VOORTREKKER<br>ROAD AND GO 3<br>TO SPRINGS TA<br>THE R29, TURN<br>TURN RIGHT TO<br>DAGERHAM RO<br>PASSENGERS, J<br>TO BOKSBURG<br>GERMISTON TA<br>LEFT INTO THE | F TAXI RANK AND DROP PASSENGERS, TURN<br>V2 FROM ERMELO, TURN RIGHT TO BORDER S'<br>JOUBERT STREET, RIGHT INTO ENNIS STREE<br>INTO BETHAL AT ROAD N17, FROM BETHAL TA<br>STREET, TURN RIGHT AND TAKE THE N17 TO TF<br>STREETAND USING THE N17 GO TO KINGROSS<br>STRAIGHT TO LEANDRA TAXI RANK AND DROP<br>XI RANK AND DROP PASSENGERS WITH THE R<br>RIGHT WITH R29, INTO PAUL KRUGER STREET<br>MAIN REEF ROAD, LEFT INTO THE R23 USING<br>AD, TURN LEFT TO BOLTON ROAD, TURN TO LI'<br>ROM BENONI TAXI RANK, TURN RIGHT TO BU<br>XI RANK AND DROP PASSENGERS, TURN RIK<br>XI RANK AND DROP PASSENGERS, TURN RIK<br>XI RANK, DROP AND PICK PASSENGERS, FROM<br>M2 TO JOHANNESBURG, GO STRAIGHT ON THE<br>FT INTO CHARLES STREET, TURN RIGHT INTO | ER STREET, TURN LI<br>TO N2 FROM R33, PA<br>TREET, TURN LEFT II<br>T, PASS ERMELO TA<br>XI RANK AND DROP<br>RICHARD, FROM TRIC<br>STAXI RANK AND DR<br>PASSENGERS USING<br>(29 AND PASS DEVOI<br>AND THEN GO STRA<br>AND THEN GO STRA<br>THE HEIDELBERG RG<br>VERPOOL ROAD, TUI<br>SMINGHAM ROAD, LE<br>GHT TO RONDEBULT<br>I GERMISTON TAXI R<br>M2 TO JOHANNESB | EFT TO JOUBERT STREET, TURN RIGHT TO MARK STREET, INTO<br>SS KERK STREET, PIET RETIEF TO ERMELO AND DROP<br>ITO WEDGE WOOD LANE, TURN RIGHT INTO SLUITEN STREET,<br>KI RANK AND DROP PASSENGERS, LEFT INTO OOSTHUIZEN<br>"ASSENGERS, GO STRAIGHT INTO SCHEEPERS STREET, RIGHT<br>HARD AND DROP PASSENGERS, GO STRAIGHT WITH<br>OP PASSENGERS, FROM KINGROSS TAXI RANK USE THE MAIN<br>IS THE N17 FROM LEANDRA USE NORDA STREET AND GO STRAIG<br>I, FROM SPRINGS USING THE ERMELO ROAD, GO STRAIGHT TO<br>GHT TO BENONI USING THE ERMELO ROAD, GO STRAIGHT TO<br>GHT TO BENONI USING THE R29, TURN LEFT TO MAIN REEF RO/<br>JAD, RIGHT AT THE M56 LANCASTER ROAD, TURN RIGHT TO<br>FIN LEFT TO LITON ROAD TO BENONI TAXI RANK, DRO PAND PIC<br>FT TO THE M56, LINCOLN ROAD, LEFT INTO COMMISSION STREET<br>ROAD M46 TO GERMISTON TURN RIGHT TO RAILWAY STREET TURG<br>AND TURN LEFT INTO HARROW ROAD USING THE M31 OFF<br>END STREET GO STRAIGHT TO NOORD AND CLAIM TAXI RANK, |
| 12.6    | FROM PIENSRA   | 052972 - BILANYONI TO PAULPIETERSBURG.<br>ND ROAD P271, VIA NGWANYA, TURN LEFT TO<br>STREET RIGHT INTO TAXI RANK, PICK AND DRO  |   | NTO MARK STREET, TURN LEFT INTO HIGH STREET, TURN LEFT  |
| 12.7    |  | 052976 - APPROVED TAXI RANK AT LUJOJWAN   |   |   |
|         | RIGHT INTO TH  | E TAXI RANK, DROP AND PICK PASSENGERS.  | DIN R33, STRAIGHT IN  | TO MARK STREET, TURN LEFT INTO JOUBERT STREET, TURN   |
| 2.8     | FROM PIENSRA<br>PASSENGERS.  |   |   | RUGER STREET INTO THE TAXI RANK, PICK AND DROP  |
| 12.9    |  | RIGHT INTO THE TAXI RANK AT KRUGER STREE<br>052970 - MDWADLAZA TO PAULPIETERSBURG   | ET, DROP AND PICK I   | ASSENGERS.  |
| 12.10   | FROM MDWADL<br>2207J92207J900<br>FROM DUMBE L  | AZA INTO PIENSRAND P271,TURN LEFT TO JOII<br>052973 - DUMBE TO PAULPIETERSBURG<br>OCATION TURN RIGHT TO JOIN R33, STRAIGHT  | INTO MARK STREET  | O MARK STREET TURN INTO JOUBERT<br>, TURN LEFT INTO HIGH STREET, TURN LEFT INTO KRUGER  |
| 12.11   | 2207J92207J900<br>FROM APPROVI<br>FROM PIENSRA   |   | XI RANK IN PAULPIE <sup>-</sup><br>RSBURG FROM THO  | TERSBURG<br>LAKELE JOIN PIENSRAND ROAD P271, TURN LEFT TO JOIN R33,<br>R STREET, RIGHT INTO THE TAXI RANK, DROP AND PICK  |
|         | FROM PIENSRA   | ND ROAD P271, TURN LEFT TO JOIN R33, STRA<br>RIGHT INTO THE TAXI RANK, PICK AND DROP P  |   | ET, TURN INTO JOUBERT STREET, TURN RIGHT INTO KERK  |
| 12.12   | 2207.192207.1900   | 052975 - LONGRIDGE TO PAULPIETERSBURG   |   |   |



## transport Department: Transport Province of KwaZulu-Natal

GAZETTE

LGKZNG48-2023-MAR REGION: ALL

| 12.13 | 2207J92207J900052977 - MANGOSUTHU TO PAULPIETERSBURG<br>FROM MANGOSUTHU INTO PIENSRANS ROAD P271, TURN LEFT TO R33, STRAIGHT INTO MARK STREET, TURN INTO JOUBERT STREET, TURN RIGHT<br>INTO TAXI RANK, DROP AND PICK PASSENGERS   |
|-------|---|
| 12.14 | 2207 J92207 J900052978 - OPHUZANE TO PAULPIETERSBURG<br>FROM OPHUZANE, JOIN PIENSRAND ROAD P271, TURN LEFT TO JOIN R33, STRAIGHT INTO MARK STREET, TURN INTO JOUBERT STREET, TURN RIGHT<br>INTO KERK STREET, TURN RIGHT INTO THE TAXI RANK, DROP AND PICK PASSENGERS  |
| 12.15 | 2207 J92207 J900052979 - THOLAKELE TO PAULPIETERSBURG<br>FROM APPROVED TAXI RANK IN THOLAKELE, JOIN PIENSRAND ROAD P271, TURN LEFT TO JOIN R33 STRAIGHT INTO MARK STREET, TURN LEFT INTO<br>HIGH STREET, TURN LEFT INTO KRUGER STREET, INTO THE RANK, PICK AND DROP PASSENGERS  |
| 12.16 | 2207J92207J900052980 - UBIVANYANA TO PAULPIETERSBURG<br>FROM UBIVANYANA TURN LEFT TO JOIN R33, STRAIGHT TO PAULPIETTERSBURG, TURN LEFT TO HIGH STREET, TURN RIGHT INTO KRUGER STREET,<br>STRAIGHT INTO THE RANK, PICK AND DROP PASSENGERS   |
| 12.17 | 2207 J92207 J900052981 - KLEMPSLUST TO PAULPIETERSBURG<br>FROM APPROVED TAXI RANK KLEMPSLUST TURN LEFT TO JOIN R33, STRAIGHT TO PAULPIETTERSBURG, TURN LEFT TO HIGH STREET, TURN RIGHT<br>INTO KRUGER STREET, STRAIGHT INTO THE RANK, DROP AND PICK PASSENGERS  |
| 12.18 | 2100GN2207J510055221 - PAULPIETERSBURG TO VRYHEID<br>FROM TAXI RANK PAULPIETERSBURG TO VRYHEID, STRAIGHT TO NATAL SPAR, TURN RIGHT INTO R33, RIGHT INTO TAXI RANK IN VRYHEID.   |
| 12.19 | 2100GN2100GN00053004 - CONDITIONS/RESTRICTIONS<br>1.PASSENGERS MAY BE PICKED UP AND/OR SET DOWN ONLY AT DESIGNATED TAXI RANK OR TAXI STOP, WHICH SHALL EXCLUDE BUS STOPS.<br>2. ENTRY OR RANKING ON PRIVATIE PROPERTY IS NOT PERMITTED WITHOUT PERMISSION OF THE LANDLORD, A COPY OF WHICH MUST BE SUPPLIED<br>TO THE BOARD BEFORE ISSUE OPERATING LICENSE.<br>3.WITHOUT HAVING ENTERED INTO AN AGREEMENT WITH OTHER OPERATORS ON A COMMON ROUTE, AS CONTEMPLATED BY SECTION 88 (2) (B) OF<br>ACT 22 OF 2000, THE PICKING UP OR SETTING DOWN OF PASSENGERS ON SUCH ROUTE IS NOT PERMITTED. A COPY OF SUCH AGREEMENT MUST<br>BE SUPPLIED TO THE BOARD.<br>4.AT RANKS, WHETHER ON -STREET OR OFF-STREET, ONLY THE TAXIS THAT CAN BE ACCOMMODATED IN THE DEMARCATED AREA MAY OCCUPY<br>THE RANK, EXCESS VEHICLES MUST HOLD ELSEWHERE AT DESIGNATED HOLDING AREAS.<br>5.RANK PERMITS OR LETTERS OF AUTHORITY MUST BE PRODUCED IN RESPECT OF ALL RANKS IN MUNICIPAL ARREARS, IN PARTICULAR MAJOR<br>TOWNS AND CITIES.<br>6.THE ALLOCATION OF ANY ROUTE OR PORTION OF A ROUTE IS SUBJECT TO THE CONDITION THAT IT HAS BEEN APPROVED AND ALLOCATED IN<br>GOOD FAITH AND THAT SUCH ROUTE WILL BE INVALID SHOULD IT TRANSPIRE THAT THE ROUTIC OR PORTION THEREOF WILL, OR HAS CAUSED<br>CONFLICT DUE TO IT HAVING BEEN APPROVED BASED ON INCORRECT OR FALSE INFORMATION SUPPLIED TO THE BOARD OR AS A RESULT OF AN<br>ERROR. IN SUCH INSTANCE THE OPERATING LICENSE MUST BE RETURNED TO THE BOARD FOR CORRECTION.<br>7.THE VIENCIEL MUST BE COVERD BE ROUTE INSURATED TO THE BOARD FOR CORRECTION.<br>7.THE VIENCIEL MUST BE COVERD BE RETURNED TO THE BOARD FOR CORRECTION.<br>7.THE VIENCIEL MUST BE COVERD BY MODT VEHICLE INSURANCE AS WELL AS PERSONAL LUBILITY INSURANCE |

| 2           |  | <b>transport</b> Department: Transport Province of KwaZulu-Natal   |   | • •   | ZETTE<br>IG48-2023-MAR<br>N: ALL                          |
|-------------|--|--|---|---|---|
| 1)          | Application Nur  | nber: APP0151392   | 2)  | Gazette Number: LGKZNG  | 48-2023-MAR   |
| 3)          | Applicant: BM N<br>ID NO. 65110252<br>Association: M                                     |  | 4)  | Applicant Address:<br>HIBBERDENE<br>4186  |   |
| 5)          |  | e Holder: NOT APPLICABLE   | 6)  | Existing Licence Holder A<br>NOT APPLICABLE   | ddress:   |
| 7)          |  | ion: NEW OPERATING LICENCE   | 8)  | Operating Licence Numbe   |   |
| 9)          | Vehicle Type: M  |  | 10)   | 1 X 15 (SEATED) + 0 (STAI   | NDING)  |
| 11)<br>12.1 | Region: UGU-O  | GWINI<br>0049099 - MTWALUME TO DURBAN METRO  |   |   |   |
|             | MOORE ROAD C<br>CANONGATE RO<br>FROM AN APPR<br>STREET, RIGHT<br>AS DESCRIBED            | ME TAXI RANK, TURTON, ALONG ISIPOFU RC<br>)FF-RAMP, RIGHT INTO WARWICK AVENUE, I<br>)AD AND WARWICK AVENUE AND RETURN A<br>OVED TAXI RANK AT THE CORNER OF WARV<br>INTO MARKET ROAD, LEFT INTO MOORE RC<br>IN 1, TO THE MTWALUME TAXI RANK.          | LEFT INTO ETNA LANE A<br>IS PER 1.1.<br>VICK AVENUE AND CAO<br>DAD, INTO M4 (ALBERT L         | ND PROCEED TO AN APPROVE  | ED TAXI RANK AT THE CORNER OF                             |
| 12.2        | FROM MTWALU<br>RANK (DROP AN<br>INTO REYNOLD<br>OR<br>ALONG MAIN RC<br>OR                | 0049100 - MTWALUME TO PORT SHEPSTONE<br>ME TAXI RANK, ALONG ISIPOFU ROAD TO OL<br>ID PICK UPJ LEFT INTO PORT SHEPSTONE O<br>STREET, LEFT INTO NELSON MANDELA AVE<br>DAD, RIGHT INTO ANGLICAN CHURCH ROAD,<br>RGH ROAD INTO INDUSTRIAL AREA, DROP A   | LD MAIN ROAD (PORT SI<br>ILD MAIN ROAD, TURN R<br>NUE, RIGHT INTO PORT<br>LEFT INTO NELSON MA | IGHT INTO BAISLY STREET, RÍG<br>SHEPSTONE TAXI RANK.<br>NDELA AVENUE, RIGHT INTO P              | GHT INTO CONNOR STREET, LEFT                              |
|             | AND INTO ISIPO<br>OR<br>LEFT INTO ISIPO<br>OR<br>FROM MTWALU                             | I MANDELA AVENUE RIGHT INTO REYNOLD S<br>FU OLD MAIN ROAD TO UMZUMBE MAGESTE<br>DFU ROAD TO MABHELENI SHAYA MOYA TAX<br>WE TAXI RANK ALONG KWAHLONGWA TRIBA<br>, LEFT INTO CONNOR STREET ALONG RIGHT   | ERIAL DISTRICT COURT<br>(I RANK, DROP AND PIC<br>AL AUTHORITY ROAD, RI                        | AT TURTON INTO MTWALUME <sup>-</sup><br>< UP, AND RETURN TO MTWALI<br>GHT INTO PORT SHEPSTONE ( | TAXI RANK.<br>UME TAXI RANK.<br>OLD MAIN ROAD, RIGHT INTO |
| 12.3        | 22064C22063U0  | 0047688 - 1.7 FROM MTWALUME TAXI RANK  | TO UMZUMBE  |   |   |
|             | STORE PICK AN<br>TRIBAL AUTHOF<br>-OR-<br>ALONG KWAHLO<br>LEFT TURN INTO<br>RETURN JOURN | ROAD P73 ALONG LEFT TURN INTO PEAKST<br>D DROP BACK TO MORRISONS CLINIC TAXI I<br>RITY TO HIBBERDENE.<br>DNGWA TRIBAL AUTHORITY ROAD RIGHT TU<br>D CONNOR STREET ALONG RIGHT TURN TO<br>IEY<br>ROUTES AS ABOVE. ALL LOCAL ROUTES DR                  | RANK D949 LEFT TURN<br>RN INTO PORT SHEPST<br>REYNOLD STREET ALO                              | NTO ETSHENI D950 PICK AND I<br>ONE OLD MAIN ROAD RIGHT TU                                       | DROP ALONG KWAHLONGWA<br>JRN INTO BAISLY STREET ALONG     |
| 12.4        | 22064C22063V0  | 047687 - MTWALUME TO HIBBERDENE  |   |   |   |
|             |  | JME TAXI RANK TO HIBBERDENE LEFT TURN<br>AY ALONG LEFT TURN INTO HIBBERDENE S  |   | AIN ROAD, RIGHT TURN INTO M   | TWALUME STATION 79 RIGHT TURN                             |
| 12.5        | 22064C22066V10   | 0049101 - MTWALUME TO UMZINTO  |   |   |   |
|             | INTO IFAFA BEA<br>ALONG R104 WE<br>OR<br>FROM MTWALU<br>UMZINTO MAIN<br>OR               | WE TAXI RANK ALONG ISIPOFU OLD MAIN RC<br>CH, NO R84 (DROP AND PICK UP) AND RETU<br>IST, RIGHT INTO UMZINTO AND PROCEED TO<br>WE TAXI RANK LEFT INTO AND ALONG UMZIN<br>ROAD AND PROCEED RIGHT INTO UMZINTO<br>RK RYNIE OLD MAIN ROAD AND PROCEED TO | IRN TO N2 FREEWAY, AI<br>O UMZINTO TAXI RANK.<br>NTO OLD MAIN ROAD, LI<br>TAXI RANK.          | .ONG N2, LEFT INTO PARK RÝN<br>EFT INTO ESPERANZA MAIN RC                                       | IIE AND PROCEED TO UMZINTÖ<br>NAD TO UMZINTO, RIGHT INTO  |
|             | PROCEED ALON   | IG THE SAME ROUTE TO UMZINTO.  |   |   |   |
|             | INTO N2 FREEW<br>ROAD ALONG IS<br>OR   | AD, KIO4 FROM UMZUNDE, LEFT INTO FARK<br>AY, LEFT INTO UMZUNDE RIGHT TURN ALO<br>IPOFU ROAD, RIGHT INTO MTWALUME TAXI<br>TAXI RANK ALONG MAIN ROAD RIGHT TURN  | NG MTWALUME WEST S<br>RANK.   | IDE OF MTWALUME R79 LEFT I  | NTO PORT SHESPTONE OLD MAIN                               |

|      |                               | <b>transport</b><br>Department:<br>Transport<br><b>Province of KwaZulu-Natal</b> |  | GAZETTE<br>LGKZNG48-2023-MAR<br>REGION: ALL                                       |
|------|-------------------------------|--|--|---|
| 12.6 | 2206LS22066V10                | 047685 - MTWALUME TO UMZINTO   |  |   |
|      | IFAFA BEACH NO                |  |  | ET TURN INTO N2 FREEWAY LEFT TURN INTO<br>IMZINTO 104 ALONG WEST OF PARK RYNIE TO |
|      | RIGHT INTO UM<br>SCOTTBURGH H | ZINTO MAIN ROAD ALONG RIGHT TURN II  | OLD MAIN ROAD ALONG LEFT TURN INTO ESI<br>ITO UMZINTO TAXI RANK OR RIGHT TURN INTO<br>IH HOSPITAL RIGHT TURN INTO SCOTTBURGH<br>IMZINTO TAXI RANK. | D PARK RYNIE OLD MAIN ROAD ALONG  |
|      | BACK INTO N2 F                | AD UMZINTO LEFT TURN INTO PARK RYI   | NE ROAD RIGHT TURN INTO N2 FREEWAY ALC<br>HT TURN ALONG MTWALUME 79 LEFT TURN II   |   |
|      | -OR-                          |  |  |   |
|      | RETURN FROM<br>RANK.          | UMZINTO TAXI RANK ALONG MAIN ROAD  | RIGHT TURN INTO HIBBERDENE OLD MAIN RO   | AD ALONG RIGHT TURNS MTWALUME TAXI  |
| 12.7 | 2206LS22067A10                | 047684 - MTWALUME TO PORT SHEPSTO  | NE   |   |
|      | DROP AND PICK                 | UP THEN TURN LEFT INTO PORT SHEPS<br>LEFT TURN INTO REYNOLD STREET ALC           | D PORT SHEPSTONE AND HIBBERDENE TURN<br>TONE OLD MAIN ROAD ALONG RIGHT TURN IN<br>NG LEFT TURN INTO NELSON MANDELA AVEN                            | TO BAISLY STREET RIGHT TURN INTO CONNOR   |
|      | -OR-                          |  |  |   |
|      |                               |  | HURCH ROAD ALONG LEFT TURN INTO NELSO<br>DAD INTO FACTORIES DROP AND PICK BACK II  | N MANDELA AVENUE ALONG RIGHT TURN INTO<br>NTO PORT SHEPSTONETAXI RANK.            |

|      |  | <b>transport</b> Department: Transport Province of KwaZulu-Natal  |  | <b>GAZETTE</b><br>LGKZNG48-2023-MAR<br>REGION: ALL   |
|------|--|---|--|--|
| 1)   | Application Nur  | nber: APP0151393  | 2)                                       | Gazette Number: LGKZNG48-2023-MAR  |
| 3)   | Applicant: B MV<br>ID NO. 72111252<br>Association: MF  |   | 4)                                       | Applicant Address:<br>P.O.BOX 430<br>MPUMALANGA<br>HAMMERSDALE<br>KWA-ZULU NATAL<br>3700   |
| 5)   | Existing Licence<br>ID NO. NOT APP   | e Holder: NOT APPLICABLE<br>PLICABLE  | 6)                                       | Existing Licence Holder Address:<br>NOT APPLICABLE   |
| 7)   | Type of applicat   | tion: NEW OPERATING LICENCE   | 8)                                       | Operating Licence Number: LGKZN1503000381  |
| 9)   | Vehicle Type: M  | INIBUS TAXI   | 10)                                      | 1 X 9-16 (SEATED) + 0 (STANDING)   |
| 11)  | Region: DURBA  | N WEST  |  |  |
| 12.2 | ROUTE: P385, N<br>OUTBOUND: FR<br>ROUTE: VR PLA  | M MPUMALANGA.<br>3, P418, CHURCH STREET, VR PLANK SQUARE TO CAMP<br>OM CAMPERDOWN TAXI RANK – ADJACENT TO CAMPER<br>NK SQUARE, SHEPSTONE, BISHOP, P418, N3, P385 TO MI<br>2052050 - CHARTER SERVICE.  | DOWN STA                                 |  |
|      |  |   |  | O PICKING UP OR SETTING DOWN OF PASSENGERS EN ROUTE.   |
| 12.3 | INBOUND: FROM<br>CHURCH, MASU<br>OUTBOUND: FR  | KWANA (EAST), BOOM STREET TO BOOM / RETIEF TAXI   | ERCHANGE<br>TERMINAL                     | , N3, MARKET ROAD INTERCHANGE, N3, BHAMBATHA (GREYTOWN),   |
|      | Þ338 (UMLAAS F<br>BOOM.<br>(B) P385, N3, P4<br>P338 (UMLAAS F<br>PIETERMARITZ<br>ALTERNATIVE – | 18, CHURCH STREET, VR PLANK SQUARE (CAMPERDOW<br>ROAD) INTERCHANGE, N3, MARKET ROAD INTERCHANGE<br>18, CHURCH STREET, VR PLANK SQUARE (CAMPERDOW<br>ROAD), INTERCHANGE, N3, MARKET ROAD INTERCHANGE<br>STREET, PINE STREET, BOOM STREET.<br>OUTBOUND, | E, N3, BHAN<br>'N TAXI RAN<br>E, N3, ARM | IK KPX0021, VR PLANK SQUARE, SHEPSTONE, BISHOP, P418, N3 /<br>IBATHA (GREYTOWN), CHURCH STREET, MASUKWANA (EAST),<br>IK KPX 0021), VR PLANK SQUARE, SHEPSTONE, BISHOP, P418, N3 /<br>ITAGE, CHATTERTON, BOSHOFF, BOOM STREET, RETIEF STREET,<br>S ROAD) INTERCHANGE, P418, CHURCH STREET, VR PLANK |
|      | RESTRICTIONS:<br>ALONG MARKET  | STONE, BISHOP, P418, N3, P385.<br>TROAD, OFF-RAMP TO MARKET ROAD, ON-RAMP, ONLY (<br>LONG THIS SECTION OF THE ROUTE IS NOT PERMITTED  |  | IG OF PASSENGERS IS PERMITTED. THE LOADING OF  |

| ×.    |   | trancnart   |  | 0 A 75775  |
|-------|---|---|--|--|
| 2     |   | transport   |  | GAZETTE  |
| 2     |   | Department:<br>Transport  |  | LGKZNG48-2023-MAR  |
| -     | Statement State                                       | Province of KwaZulu-Natal   |  | REGION: ALL  |
| 1)    | Application Nur                                       | nber: APP0151396  | 2)                                     | Gazette Number: LGKZNG48-2023-MAR  |
| 3)    | Applicant: HS K<br>ID NO. 80051359<br>Association: KF |   | 4)                                     | Applicant Address:<br>P O BOX 387<br>KRANSKOP<br>3268  |
| 5)    | Existing Licence<br>ID NO. NOT APP                    | e Holder: NOT APPLICABLE<br>PLICABLE  | 6)                                     | Existing Licence Holder Address:<br>NOT APPLICABLE   |
| 7)    | Type of applicat                                      | tion: NEW OPERATING LICENCE   | 8)                                     | Operating Licence Number: NOTAVAILABLE   |
| 9)    | Vehicle Type: M                                       | IINIBUS   | 10)                                    | 1 X 15 (SEATED) + 0 (STANDING)   |
| 11)   | Region: UMGUN   | NGUNDLOVU   |  |  |
| 12.1  | 2202C722068T10  | 0054174 - KRANSKOP TO PIETERMARITZBURG AND  | RETURN                                 |  |
|       | R33 TO LEFT MI  |   | ITZBURG ON R33 F                       | ROM MAIN ROAD TURN RIGHT R74 AND THEN TURN LEFT AHERNS<br>ROAD, PICK AND DROP NEW HANOVER, MPOLWENI UNTIL<br>D MASUKWANA TAXI ASSOCIATION AND RETURN.  |
| 12.2  | 2207KA1205GJ1   | 0054181 - KRANSKOP TO JOHANNESBURG AND RE   | ETURN.                                 |  |
|       | WEENEN, JOIN I  | OP TAXI RANK JOIN ALWYN STREET AND TURN RIC<br>R104 TO N11, FROM N11 TO N3 AND M1 IN JOHANN<br>'O WANDERES TAXI AND RETURN. | GHT AT MAIN ROAL<br>IESBURG FROM M     | D STRAIGHT TO R74 TURN RIGHT AT R74 PASS GREYTOWN TO<br>1 JOIN JOE SLOVO STREET TO ANDERSON STREET AND THEN TO   |
| 12.3  | 2207KA22027Q1   | 0054167 - KRANSKOP TO STANGER AND RETURN.   |  |  |
|       | STANGER AT ST   | OP TAXI RANK TO ALWYN STREET AND TURN TO N<br>FANGER R74 TURN RIGHT KINGSHAKA ROAD AND<br>AXI RANK AND RETURN.              | IAIN ROAD, FROM<br>LEFT LINK ROAD F    | MAIN ROAD TURN LEFT R74 PASS MAPHUMALO STRAIGHT TO<br>ROM LINK ROAD TURN RIGHT TO BALCOMB STREET AND RIGHT   |
| 12.4  | MAIN ROAD AND   | 0054172 - KRANSKOP TO GREYTOWN. FROM KRAN<br>D TURN RIGHT R74 STRAIGHT TO GREYTOWN FRC<br>EYTOWN TAXI RANK AND RETURN.      | NSKOP TAXI RANK<br>DM DURBAN STREE     | TURN RIGHT ALWYN STREET, FROM ALWYN STREET TURN RIGHT<br>ET TURN LEFT MAIKLAND STREET AND TURN RIGHT SARGEANT  |
| 12.5  | 2207KA2206LS1   | 0054162 - KRANSKOP TO DURBAN AND RETURN:  |  |  |
|       | STANGER. FROI<br>ROAD AND TUR                         | M STANGER JOIN N2 STRAIGHT TO DURBAN FROM   | 1 N2 TURN LEFT TO<br>3 BEREA, TURN RIO | RIGHT TO MAIN ROAD, AND THEN TURN LEFT TO R74 DOWN TO<br>0 M41 AND TURN LEFT TO M4, JOIN M17 FROM M4 TO UMNGENI<br>3HT TO WARWICK AVENUE ROM M13 BEREA AND THEN JOIN M4  |
| 12.6  | 2207KA2206WA  | 10054166 - FROM KRANSKOP TO MANDINI AND RET   | TURN                                   |  |
|       | FROM KRANSKO<br>R102, FROM R10                        | DP TAXI RANK TO ALWYN STREET FROM ALWYN S<br>D2 TOP P415 AND TURN RIGHT TO P459 AND LEFT                                    | TREET TURN RIGH<br>MANDINI TAXI RAN    | IT TO MAIN TURN ELFT KWAJIM R74 TIO P110 AND TURN LEFT<br>IK AND RETURN.   |
| 12.7  | ROAD, FROM M  | 0054176 - KRANSKOP TO NKANDLA AND RETURN.<br>AIN ROAD TURN LEFT P162 PICK AND DROP MAKH<br>9 NKANDLA TAXI RANK AND RETURN.  | FROM KRANSKOP<br>ABELENI , DOLWA       | TAXI RANK TURN RIGHT ALWYN STREET AND LEFT TO MAIN<br>NE AND NSUZE AREA TO NKANDLA TURN RIGHT HADEBE STREET  |
| 12.8  | 2207KA2207KA0   | 0054169 - KRANSKOP TO MAPHUMALO AND RETU  | RN.                                    |  |
|       | FROM KRANSKO<br>DROP RIGHT TO                         | DP TAXI RANK JOIN ALWYN STREET AND RIGHT M<br>D KWAMAPHUMALO. FROM R74 TURN RIGHT D893                                      | AIN ROAD, FROM N<br>TO MAPHUMALO T     | IAIN ROAD TURN LEFT R74 PASS KWAMXHOSA RANK PICK AND<br>AXI RANK AND RETURN.   |
| 12.9  | 2207KA2207KA0   | 0054178 - KRANSKOP TO NTUNJAMBALI AND RETU  | JRN.                                   |  |
|       | FROM KRANSKO<br>AND DROP AND                          | DP TAXI RANK TURN RIGHT ALWYN STREET TO MA<br>RETURN.   | AIN ROAD, TURN LE                      | EFT TO MAIN ROAD STRAIGHT TO D1338 NTUNJAMBILI RANK PICK   |
| 12.10 | 2207KA2207KA0   | 0054180 - KRANSKOP TO NDONDONDWANE AND F  | RETURN                                 |  |
|       |   | DP TAXI RANK TURN RIGHT ALWYN STREET AND T<br>E TAXI RANK USING D881 AND RETURN - PICK ANI                                  |  | AD , TAKE LEFT FROM ALWYN AND PASS NTUNJAMBILI TO  |
| 12.11 | 2207KA2207XJ1   | 0054164 - KRANSKOP TO EMPANGENI AND RETUR   | N                                      |  |
|       | P110, TURN LEF<br>RAIL TAXI RANK                      | T TO R102, FROM P110 STRAIGHT TO GINGINDLO  | /U AND LEFT R66 T<br>RANK. FROM EMPA   | THEN TURN LEFT TO P74, FROM P74 TURN LEFT AT KWAJIM TO<br>TO RIGHT R102 AGAIN STRAIGHT TO EMPANGENI, AT EMPANGENI<br>MGENI RAIL TAXI RANK TURN RIGHT TO TANNER ROAD TO MAIN<br>RIGHT TO EMPANGENI TOP RANK AND RETURN. |

|       | transport<br>Department:<br>Transport<br>Province of KwaZulu-Natal  |                                   | GAZETTE<br>LGKZNG48-2023-MAR<br>REGION: ALL   |
|-------|---|-----------------------------------|---|
| 1)    | Application Number: APP0151402  | 2)                                | Gazette Number: LGKZNG48-2023-MAR   |
| 3)    | Applicant: SS NENE<br>ID NO. 8001106095086<br>Association: KRANSKOP TAXI ASSOCIATION  | 4)                                | Applicant Address:<br>P O BOX 387<br>KRANSKOP<br>3268   |
| 5)    | Existing Licence Holder: NOT APPLICABLE<br>ID NO. NOT APPLICABLE  | 6)                                | Existing Licence Holder Address:<br>NOT APPLICABLE  |
| 7)    | Type of application: NEW OPERATING LICENCE  | 8)                                | Operating Licence Number: NOTAVAILABLE  |
| 9)    | Vehicle Type: MINIBUS   | 10)                               | 1 X 15 (SEATED) + 0 (STANDING)  |
| 11)   | Region: UMGUNGUNDLOVU   |                                   |   |
| 12.1  | 2202C722068T10054174 - KRANSKOP TO PIETERMARITZBURG AND   | RETURN                            |   |
|       | FROM KRANSKOP TAXI RANK TURN RIGHT ALWYN STREET AND JC<br>R33 TO LEFT MISPAH R33 DELIVER PASSENGERS TO PIETERMARI<br>PIETERMARITZBURGIN CHURCH STREET AND DELIVER THE PASSE   | TZBURG ON R33                     | ROM MAIN ROAD TURN RIGHT R74 AND THEN TURN LEFT AHERNS<br>ROAD, PICK AND DROP NEW HANOVER, MPOLWENI UNTIL<br>O MASUKWANA TAXI ASSOCIATION AND RETURN. |
| 12.2  | 2207KA1205GJ10054181 - KRANSKOP TO JOHANNESBURG AND RE  | TURN.                             |   |
|       | FROM KRANSKOP TAXI RANK JOIN ALWYN STREET AND TURN RIG<br>WEENEN, JOIN R104 TO N11, FROM N11 TO N3 AND M1 IN JOHANNE<br>COMMITION INTO WANDERES TAXI AND RETURN.  |                                   |   |
| 12.3  | 2207KA22027Q10054167 - KRANSKOP TO STANGER AND RETURN.  |                                   |   |
|       | FROM KRANSKOP TAXI RANK TO ALWYN STREET AND TURN TO MAIN ROAD, FROM MAIN ROAD TURN LEFT R74 PASS MAPHUMALO STRAIGHT TO<br>STANGER AT STANGER R74 TURN RIGHT KINGSHAKA ROAD AND LEFT LINK ROAD FROM LINK ROAD TURN RIGHT TO BALCOMB STREET AND RIGHT<br>TO STANGER TAXI RANK AND RETURN. |                                   |   |
| 12.4  | 2207KA2202C700054172 - KRANSKOP TO GREYTOWN. FROM KRAN:<br>MAIN ROAD AND TURN RIGHT R74 STRAIGHT TO GREYTOWN FROM<br>STREET TO GREYTOWN TAXI RANK AND RETURN.   | SKOP TAXI RANK<br>M DURBAN STREI  | TURN RIGHT ALWYN STREET, FROM ALWYN STREET TURN RIGHT<br>ET TURN LEFT MAIKLAND STREET AND TURN RIGHT SARGEANT   |
| 12.5  | 2207KA2206LS10054162 - KRANSKOP TO DURBAN AND RETURN:   |                                   |   |
|       | FROM KRANSKOP TAXI RANK TURN RIGHT TO ALWYN STREET, FR<br>STANGER. FROM STANGER JOIN N2 STRAIGHT TO DURBAN FROM<br>ROAD AND TURN RIGHT TO LEOPOLD ROAD FROM THERE TO MI3<br>NORTH COAST ALICE STREET TO YMCA RANK IN DURBAN AND RE  | N2 TURN LEFT TO<br>BEREA, TURN RI | O M41 AND TURN LEFT TO M4, JOIN M17 FROM M4 TO UMNGENI  |
| 12.6  | 2207KA2206WA10054166 - FROM KRANSKOP TO MANDINI AND RET   | URN                               |   |
|       | FROM KRANSKOP TAXI RANK TO ALWYN STREET FROM ALWYN ST<br>R102, FROM R102 TOP P415 AND TURN RIGHT TO P459 AND LEFT N   | IANDINI TAXI RAI                  | NK AND RETURN.  |
| 12.7  | 2207KA2207EP10054176 - KRANSKOP TO NKANDLA AND RETURN. F<br>ROAD, FROM MAIN ROAD TURN LEFT P162 PICK AND DROP MAKHA<br>THEN RIGHT TO NKANDLA TAXI RANK AND RETURN.  |                                   |   |
| 12.8  | 2207KA2207KA00054169 - KRANSKOP TO MAPHUMALO AND RETUR  | N.                                |   |
|       | FROM KRANSKOP TAXI RANK JOIN ALWYN STREET AND RIGHT MA<br>DROP RIGHT TO KWAMAPHUMALO. FROM R74 TURN RIGHT D893 T  | O MAPHUMALO                       |   |
| 12.9  | 2207KA2207KA00054178 - KRANSKOP TO NTUNJAMBALI AND RETUI  | RN.                               |   |
|       | FROM KRANSKOP TAXI RANK TURN RIGHT ALWYN STREET TO MAI<br>AND DROP AND RETURN.  |                                   | EFT TO MAIN ROAD STRAIGHT TO D1338 NTUNJAMBILI RANK PICK  |
| 12.10 | 2207KA2207KA00054180 - KRANSKOP TO NDONDONDWANE AND RE  | ETURN                             |   |
|       | FROM KRANSKOP TAXI RANK TURN RIGHT ALWYN STREET AND TH<br>NDONDONWANE TAXI RANK USING D881 AND RETURN - PICK AND  | DROP.                             | AD , TAKE LEFT FROM ALWYN AND PASS NTUNJAMBILI TO   |
| 12.11 | 2207KA2207XJ10054164 - KRANSKOP TO EMPANGENI AND RETURN   | l                                 |   |
|       | FROM KRANSKOP TAXI RANK TO ALWYN STREET TURN RIGHT TO<br>P110, TURN LEFT TO R102, FROM P110 STRAIGHT TO GINGINDLOV/<br>RAIL TAXI RANK OFF LOAD AND CONTINUE TO EMPANGENI TOP R/<br>ROAD TO MAXWELL STREET AND THEN TURN LEFT TO BYNNE STF   | U AND LEFT R66<br>ANK. FROM EMPA  | TO RIGHT R102 AGAIN STRAIGHT TO EMPANGENI, AT EMPANGENI   |

| K     |  | transport  |                             | CAZETTE   |
|-------|--|--|-----------------------------|---|
| 25    |  | transport<br>Department:   |                             | GAZETTE   |
| 1     |  | Transport  |                             | LGKZNG48-2023-MAR   |
| ~     | Allowage Sure P                                      | Province of KwaZulu-Natal  |                             | REGION: ALL   |
| 1)    | Application Nur                                      | mber: APP0151403   | 2)                          | Gazette Number: LGKZNG48-2023-MAR   |
| 3)    | Applicant: KJ N<br>ID NO. 7801016<br>Association: KF |  | 4)                          | Applicant Address:<br>C/O SANDLENI STORE<br>P O BOX 96<br>KRANSKOP<br>3268  |
| 5)    | Existing Licenc<br>ID NO. NOT APP                    | e Holder: NOT APPLICABLE<br>PLICABLE   | 6)                          | Existing Licence Holder Address:<br>NOT APPLICABLE  |
| 7)    | Type of applica                                      | tion: NEW OPERATING LICENCE  | 8)                          | Operating Licence Number: NOTAVAILABLE  |
| 9)    | Vehicle Type: N                                      | IINIBUS  | 10)                         | 1 X 15 (SEATED) + 0 (STANDING)  |
| 11)   | Region: UMGUN  |  |                             |   |
| 12.1  | 2202C722068T1  | 0054174 - KRANSKOP TO PIETERMARITZBURG AND RE  | TURN                        |   |
|       | R33 TO LEFT MI                                       | OP TAXI RANK TURN RIGHT ALWYN STREET AND JOIN<br>ISPAH R33 DELIVER PASSENGERS TO PIETERMARITZE<br>BURGIN CHURCH STREET AND DELIVER THE PASSENC | URG ON R33                  | ROM MAIN ROAD TURN RIGHT R74 AND THEN TURN LEFT AHERNS<br>ROAD, PICK AND DROP NEW HANOVER, MPOLWENI UNTIL<br>'O MASUKWANA TAXI ASSOCIATION AND RETURN.  |
| 12.2  | 2207KA1205GJ1  | 0054181 - KRANSKOP TO JOHANNESBURG AND RETUR   | RN.                         |   |
|       | WEENEN, JOIN   |  |                             | D STRAIGHT TO R74 TURN RIGHT AT R74 PASS GREYTOWN TO<br>11 JOIN JOE SLOVO STREET TO ANDERSON STREET AND THEN TO   |
| 12.3  | 2207KA22027Q1  | 0054167 - KRANSKOP TO STANGER AND RETURN.  |                             |   |
|       | STANGER AT S   |  |                             | MAIN ROAD TURN LEFT R74 PASS MAPHUMALO STRAIGHT TO<br>FROM LINK ROAD TURN RIGHT TO BALCOMB STREET AND RIGHT   |
| 12.4  | MAIN ROAD ANI  | 0054172 - KRANSKOP TO GREYTOWN. FROM KRANSKO<br>D TURN RIGHT R74 STRAIGHT TO GREYTOWN FROM D<br>EYTOWN TAXI RANK AND RETURN.                   | OP TAXI RANK<br>URBAN STRE  | TURN RIGHT ALWYN STREET, FROM ALWYN STREET TURN RIGHT<br>ET TURN LEFT MAIKLAND STREET AND TURN RIGHT SARGEANT   |
| 12.5  | 2207KA2206LS1  | 0054162 - KRANSKOP TO DURBAN AND RETURN:   |                             |   |
|       | STANGER. FRO<br>ROAD AND TUR                         | M STANGER JOIN N2 STRAIGHT TO DURBAN FROM N2   | TURN LEFT T<br>REA, TURN RI | N RIGHT TO MAIN ROAD, AND THEN TURN LEFT TO R74 DOWN TO<br>O M41 AND TURN LEFT TO M4, JOIN M17 FROM M4 TO UMNGENI<br>GHT TO WARWICK AVENUE ROM M13 BEREA AND THEN JOIN M4   |
| 12.6  | 2207KA2206WA   | 10054166 - FROM KRANSKOP TO MANDINI AND RETURI   | N                           |   |
|       | R102, FROM R1  | 02 TOP P415 AND TURN RIGHT TO P459 AND LEFT MAN  | IDINI TAXI RAI              |   |
| 12.7  | ROAD, FROM M   |  |                             | TAXI RANK TURN RIGHT ALWYN STREET AND LEFT TO MAIN<br>INE AND NSUZE AREA TO NKANDLA TURN RIGHT HADEBE STREET  |
| 12.8  | 2207KA2207KA0  | 00054169 - KRANSKOP TO MAPHUMALO AND RETURN.   |                             |   |
|       |  | OP TAXI RANK JOIN ALWYN STREET AND RIGHT MAIN I<br>D KWAMAPHUMALO. FROM R74 TURN RIGHT D893 TO N   |                             | MAIN ROAD TURN LEFT R74 PASS KWAMXHOSA RANK PICK AND<br>TAXI RANK AND RETURN.   |
| 12.9  | 2207KA2207KA0  | 00054178 - KRANSKOP TO NTUNJAMBALI AND RETURN.   |                             |   |
|       | AND DROP AND   | RETURN.  |                             | EFT TO MAIN ROAD STRAIGHT TO D1338 NTUNJAMBILI RANK PICK  |
| 12.10 | 2207KA2207KA0  | 00054180 - KRANSKOP TO NDONDONDWANE AND RETU   | IRN                         |   |
|       | NDONDONWAN   | E TAXI RANK USING D881 AND RETURN - PICK AND DF  | i to main ro.<br>Rop.       | AD , TAKE LEFT FROM ALWYN AND PASS NTUNJAMBILI TO   |
| 12.11 | 2207KA2207XJ1  | 0054164 - KRANSKOP TO EMPANGENI AND RETURN   |                             |   |
|       | P110, TURN LEF<br>RAIL TAXI RANK                     | T TO R102, FROM P110 STRAIGHT TO GINGINDLOVU A   | ND LEFT R66<br>K, FROM EMPA | THEN TURN LEFT TO P74, FROM P74 TURN LEFT AT KWAJIM TO<br>TO RIGHT R102 AGAIN STRAIGHT TO EMPANCENI, AT EMPANCENI<br>MIGENI RAIL TAXI RANK TURN RICHT TO TANNER ROAD TO MAIN<br>RIGHT TO EMPANGENI TOP RANK AND RETURN. |

|      |  | <b>transport</b> Department: Transport Province of KwaZulu-Natal   |                 | GAZETTE<br>LGKZNG48-2023-MAR<br>REGION: ALL  |
|------|--|--|-----------------|--|
| 1)   | Application Nun  | nber: APP0151404   | 2)              | Gazette Number: LGKZNG48-2023-MAR  |
| 3)   | Applicant: D.I M<br>ID NO. 74081553<br>Association: TU |  | 4)              | Applicant Address:<br>PO BOX 210<br>TUGELA FERRY<br>3010   |
| 5)   | Existing Licence<br>ID NO. NOT APP                     | Holder: NOT APPLICABLE<br>LICABLE  | 6)              | Existing Licence Holder Address:<br>NOT APPLICABLE   |
| 7)   | Type of applicat                                       | ion: NEW OPERATING LICENCE   | 8)              | Operating Licence Number: NOTAVAILABLE   |
| 9)   | Vehicle Type: M  | INIBUS   | 10)             | 1 X 15 (SEATED) + 0 (STANDING)   |
| 11)  | Region: UMZINY   | Ϋ́ATHI   |                 |  |
| 12.1 | MBANGWENI, OI<br>WITH RETIEF, TU                       | PHATE, OPHATE, THEN TURN LEFT WITH P73 TO R7   | 4, THEN TURN RI | -KOPI, THEN KWAKOPI TURN RIGHT WITH P128 PASS<br>GHT WITH R74 STRAIGHT TO RETIEF STREET, THEN TURN LEFT<br>REET TO WEENEN TAXI RANK DROP OFF AND RETURN BACK |
| 12.2 | STATION, CARR  |  | ROBOTS, TURN LE | R33 PASS CWAKA, PASS POMEROY, PASS HELPMEKAAR POLICE<br>EFT INTO WILSON STREET, TURN WITH VICTORIA STREET, THEN<br>TH PASSENGERS USING THE SAME ROUTE.       |
| 12.3 |  |  |                 | R33, TURN RIGHT INTO P1272 PASS SIVIVANENI PICK AND DROP,<br>I DROP OFF AND PICK UP AND RETURN USING THE SAME ROUTE  |
| 12.4 |  |  |                 | DSPITAL, PASS NGIDI PICK UP AND DROP OFF PASS CWAKA THEN<br>ENI AND RETURN WITH THE PASSENGERS USING THE SAME  |
| 12.5 | FROM APPROVE   | 0052777 - TUGELA FERRY TO PIETERMARITZBURG<br>ED TAXI RANK IN TUGELA FERRY INTO R33 PASS GF<br>SURG TAXI RANK, RETURN ALONG FORWARD ROUT |                 | NEW HANOVER INTO OLD GREYTOWN ROAD INTO  |
| 12.6 | FROM APPROVE   |  |                 | STLE PASS VOLKSRUST, STANDERTON PASS BALFOUR INTO<br>ND RETURN ALONG THE FORWARD ROUTE IN RESERVE.   |
| 12.7 |  | 0052780 - TUGELA FERRY TO GREYTOWN<br>ED TAXI RANK IN TUGELA FERRY INTO R33 ROADS,   | PASS KEATES DF  | RIFT - INTO GREYTOWN TAXI RANK RETURN ALONG THE SAME   |
| 12.8 |  | 0052781 - TUGELA FERRY TO POMEROY<br>ED TAXI RANK IN TUGELA FERRY INTO R33 AND PRO   | OCEED TO POME   | ROY TAXI RANK, RETURN ALONG THE SAME ROUTE.  |
| 12.9 | FROM APPROVE   |  |                 | NEW HANOVER INTO OLD GREYTOWN ROAD INTO N3 DROP OFF<br>ND LOAD PASSENGERS, RETURN ALONG THE FORWARD ROUTE  |

|      |   | <b>transport</b> Department: Transport Province of KwaZulu-Natal   |           | GAZETTE<br>LGKZNG48-2023-MAR<br>REGION: ALL   |
|------|---|--|-----------|---|
| 1)   | Application Num                                       | nber: APP0151406   | 2)        | Gazette Number: LGKZNG48-2023-MAR   |
| 3)   | Applicant: M MA<br>ID NO. 89010656<br>Association: TU |  | 4)        | Applicant Address:<br>P.O BOX 509<br>TUGELA FERRY<br>3010   |
| 5)   | Existing Licence<br>ID NO. NOT APP                    | a Holder: NOT APPLICABLE<br>LICABLE  | 6)        | Existing Licence Holder Address:<br>NOT APPLICABLE  |
| 7)   | Type of applicat                                      | ion: NEW OPERATING LICENCE   | 8)        | Operating Licence Number: NOTAVAILABLE  |
| 9)   | Vehicle Type: M                                       |  | 10)       | 1 X 15 (SEATED) + 0 (STANDING)  |
| 11)  | Region: UMZINY  | Ϋ́ATHI   |           |   |
| 12.1 | MBANGWENI, OF<br>WITH RETIEF, TU                      |  | N TURN R  | A-KOPI, THEN KWAKOPI TURN RIGHT WITH P128 PASS<br>IGHT WITH R74 STRAIGHT TO RETIEF STREET, THEN TURN LEFT<br>TREET TO WEENEN TAXI RANK DROP OFF AND RETURN BACK |
| 12.2 | STATION, CARR   |  | S, TURN L | / R33 PASS CWAKA, PASS POMEROY, PASS HELPMEKAAR POLICE<br>EFT INTO WILSON STREET, TURN WITH VICTORIA STREET, THEN<br>ITH PASSENGERS USING THE SAME ROUTE.       |
| 12.3 |   |  |           | / R33, TURN RIGHT INTO P1272 PASS SIVIVANENI PICK AND DROP,<br>NI DROP OFF AND PICK UP AND RETURN USING THE SAME ROUTE  |
| 12.4 |   |  |           | IOSPITAL, PASS NGIDI PICK UP AND DROP OFF PASS CWAKA THEN<br>/ENI AND RETURN WITH THE PASSENGERS USING THE SAME   |
| 12.5 | FROM APPROVE  | 1052777 - TUGELA FERRY TO PIETERMARITZBURG<br>ED TAXI RANK IN TUGELA FERRY INTO R33 PASS GREYTO'<br>JURG TAXI RANK, RETURN ALONG FORWARD ROUTE IN RI |           | NEW HANOVER INTO OLD GREYTOWN ROAD INTO   |
| 12.6 | FROM APPROVE  |  |           | ASTLE PASS VOLKSRUST, STANDERTON PASS BALFOUR INTO<br>AND RETURN ALONG THE FORWARD ROUTE IN RESERVE.  |
| 12.7 |   | 0052780 - TUGELA FERRY TO GREYTOWN<br>ED TAXI RANK IN TUGELA FERRY INTO R33 ROADS, PASS H  | KEATES D  | RIFT - INTO GREYTOWN TAXI RANK RETURN ALONG THE SAME  |
| 12.8 |   | 0052781 - TUGELA FERRY TO POMEROY<br>ED TAXI RANK IN TUGELA FERRY INTO R33 AND PROCEED   | TO POME   | ROY TAXI RANK, RETURN ALONG THE SAME ROUTE.   |
| 12.9 | FROM APPROVE  |  |           | NEW HANOVER INTO OLD GREYTOWN ROAD INTO N3 DROP OFF<br>IND LOAD PASSENGERS, RETURN ALONG THE FORWARD ROUTE  |

|           | <b>transport</b> Department:         Transport         Province of KwaZulu-Natal  |                                      | GAZETTE<br>LGKZNG48-2023-MAR<br>REGION: ALL   |
|-----------|---|--------------------------------------|---|
| 1)        | Application Number: APP0151407  | 2)                                   | Gazette Number: LGKZNG48-2023-MAR   |
| 3)        | Applicant: A DLADLA<br>ID NO. 7709055508088<br>Association: KRANSKOP TAXI ASSOCIATION   | 4)                                   | Applicant Address:<br>P O BOX 92<br>KRANSKOP<br>3268  |
| 5)        | Existing Licence Holder: NOT APPLICABLE<br>ID NO. NOT APPLICABLE  | 6)                                   | Existing Licence Holder Address:<br>NOT APPLICABLE  |
| 7)        | Type of application: NEW OPERATING LICENCE  | 8)                                   | Operating Licence Number: NOTAVAILABLE  |
| 9)        | Vehicle Type: MINIBUS   | 10)                                  | 1 X 15 (SEATED) + 0 (STANDING)  |
| 11)       | Region: UMGUNGUNDLOVU   |                                      |   |
| ,<br>12.1 | 2202C722068T10054174 - KRANSKOP TO PIETERMARITZBURG AN  | D RETURN                             |   |
|           | FROM KRANSKOP TAXI RANK TURN RIGHT ALWYN STREET AND .<br>R33 TO LEFT MISPAH R33 DELIVER PASSENGERS TO PIETERMAR<br>PIETERMARITZBURGIN CHURCH STREET AND DELIVER THE PASS  | RITZBURG ON R33                      | ROM MAIN ROAD TURN RIGHT R74 AND THEN TURN LEFT AHERNS<br>ROAD, PICK AND DROP NEW HANOVER, MPOLWENI UNTIL<br>O MASUKWANA TAXI ASSOCIATION AND RETURN. |
| 12.2      | 2207KA1205GJ10054181 - KRANSKOP TO JOHANNESBURG AND R   | ETURN.                               |   |
|           | FROM KRANSKOP TAXI RANK JOIN ALWYN STREET AND TURN RI<br>WEENEN, JOIN R104 TO N11, FROM N11 TO N3 AND M1 IN JOHANI<br>COMMITION INTO WANDERES TAXI AND RETURN.  |                                      | D STRAIGHT TO R74 TURN RIGHT AT R74 PASS GREYTOWN TO<br>1 JOIN JOE SLOVO STREET TO ANDERSON STREET AND THEN TO  |
| 12.3      | 2207KA22027Q10054167 - KRANSKOP TO STANGER AND RETURN   |                                      |   |
|           | FROM KRANSKOP TAXI RANK TO ALWYN STREET AND TURN TO MAIN ROAD, FROM MAIN ROAD TURN LEFT R74 PASS MAPHUMALO STRAIGHT TO<br>STANGER AT STANGER R74 TURN RIGHT KINGSHAKA ROAD AND LEFT LINK ROAD FROM LINK ROAD TURN RIGHT TO BALCOMB STREET AND RIGHT<br>TO STANGER TAXI RANK AND RETURN. |                                      |   |
| 12.4      | 2207KA2202C700054172 - KRANSKOP TO GREYTOWN. FROM KRAI<br>MAIN ROAD AND TURN RIGHT R74 STRAIGHT TO GREYTOWN FRO<br>STREET TO GREYTOWN TAXI RANK AND RETURN.   | NSKOP TAXI RANK<br>OM DURBAN STREI   | TURN RIGHT ALWYN STREET, FROM ALWYN STREET TURN RIGHT<br>ET TURN LEFT MAIKLAND STREET AND TURN RIGHT SARGEANT   |
| 12.5      | 2207KA2206LS10054162 - KRANSKOP TO DURBAN AND RETURN:   |                                      |   |
|           | FROM KRANSKOP TAXI RANK TURN RIGHT TO ALWYN STREET, F<br>STANGER, FROM STANGER JOIN N2 STRAIGHT TO DURBAN FRON<br>ROAD AND TURN RIGHT TO LEOPOLD ROAD FROM THERE TO M<br>NORTH COAST ALICE STREET TO YMCA RANK IN DURBAN AND R  | M N2 TURN LEFT T<br>3 BEREA, TURN RI | O M41 AND TURN LEFT TO M4. JOIN M17 FROM M4 TO UMNGENI  |
| 12.6      | 2207KA2206WA10054166 - FROM KRANSKOP TO MANDINI AND RE  | TURN                                 |   |
|           | FROM KRANSKOP TAXI RANK TO ALWYN STREET FROM ALWYN S<br>R102, FROM R102 TOP P415 AND TURN RIGHT TO P459 AND LEFT  | MANDINI TAXI RAI                     | NK AND RETURN.  |
| 12.7      | 2207KA2207EP10054176 - KRANSKOP TO NKANDLA AND RETURN,<br>ROAD, FROM MAIN ROAD TURN LEFT P162 PICK AND DROP MAKH<br>THEN RIGHT TO NKANDLA TAXI RANK AND RETURN.   |                                      | TAXI RANK TURN RIGHT ALWYN STREET AND LEFT TO MAIN<br>NE AND NSUZE AREA TO NKANDLA TURN RIGHT HADEBE STREET   |
| 12.8      | 2207KA2207KA00054169 - KRANSKOP TO MAPHUMALO AND RETU   | IRN.                                 |   |
|           | FROM KRANSKOP TAXI RANK JOIN ALWYN STREET AND RIGHT M<br>DROP RIGHT TO KWAMAPHUMALO. FROM R74 TURN RIGHT D893   |                                      |   |
| 12.9      | 2207KA2207KA00054178 - KRANSKOP TO NTUNJAMBALI AND RET  | URN.                                 |   |
|           | AND DROP AND RETURN.  |                                      | EFT TO MAIN ROAD STRAIGHT TO D1338 NTUNJAMBILI RANK PICK  |
| 12.10     | 2207KA2207KA00054180 - KRANSKOP TO NDONDONDWANE AND F   | RETURN                               |   |
|           | FROM KRANSKOP TAXI RANK TURN RIGHT ALWYN STREET AND<br>NDONDONWANE TAXI RANK USING D881 AND RETURN - PICK AN  | ID DROP.                             | AD , TAKE LEFT FROM ALWYN AND PASS NTUNJAMBILI TO   |
| 12.11     | 2207KA2207XJ10054164 - KRANSKOP TO EMPANGENI AND RETUR  | RN                                   |   |
|           | FROM KRANSKOP TAXI RANK TO ALWYN STREET TURN RIGHT TC<br>P110, TURN LEFT TO R102, FROM P110 STRAIGHT TO GINGINDLO<br>RAIL TAXI RANK OFF LOAD AND CONTINUE TO EMPANGENI TOP I<br>ROAD TO MAXWELL STREET AND THEN TURN LEFT TO BYNNE SI   | VU AND LEFT R66<br>RANK. FROM EMPA   | TO RIGHT R102 AGAIN STRAIGHT TO EMPANGENI, AT EMPANGENI   |

|      |   | <b>transport</b> Department: Transport Province of KwaZulu-Natal   |                 | GAZETTE<br>LGKZNG48-2023-MAR<br>REGION: ALL   |
|------|---|--|-----------------|---|
| 1)   | Application Nur                                       | nber: APP0151408   | 2)              | Gazette Number: LGKZNG48-2023-MAR   |
| 3)   | Applicant: SC C<br>ID NO. 80112507<br>Association: TU |  | 4)              | Applicant Address:<br>P.O BOX 380<br>TUGELA FERRY   |
| 5)   | Existing Licence<br>ID NO. NOT APP                    | e Holder: NOT APPLICABLE<br>PLICABLE   | 6)              | 3010<br>Existing Licence Holder Address:<br>NOT APPLICABLE  |
| 7)   | Type of applicat                                      | ion: NEW OPERATING LICENCE   | 8)              | Operating Licence Number: NOTAVAILABLE  |
| 9)   | Vehicle Type: M                                       | INIBUS   | 10)             | 1 X 15 (SEATED) + 0 (STANDING)  |
| 11)  | Region: UMZIN   | /ATHI  |                 |   |
| 12.1 | MBANGWENI, O<br>WITH RETIEF, T                        | PHATE, OPHATE, THEN TURN LEFT WITH P73 TO R  | 4, THEN TURN RI | -KOPI, THEN KWAKOPI TURN RIGHT WITH P128 PASS<br>GHT WITH R74 STRAIGHT TO RETIEF STREET, THEN TURN LEFT<br>TREET TO WEENEN TAXI RANK DROP OFF AND RETURN BACK |
| 12.2 | STATION, CARR   |  | ROBOTS, TURN LE | R33 PASS CWAKA, PASS POMEROY, PASS HELPMEKAAR POLICE<br>EFT INTO WILSON STREET, TURN WITH VICTORIA STREET, THEN<br>TH PASSENGERS USING THE SAME ROUTE.        |
| 12.3 |   |  |                 | R33, TURN RIGHT INTO P1272 PASS SIVIVANENI PICK AND DROP,<br>I DROP OFF AND PICK UP AND RETURN USING THE SAME ROUTE   |
| 12.4 |   |  |                 | OSPITAL, PASS NGIDI PICK UP AND DROP OFF PASS CWAKA THEN<br>ENI AND RETURN WITH THE PASSENGERS USING THE SAME   |
| 12.5 | FROM APPROVE  | 0052777 - TUGELA FERRY TO PIETERMARITZBURG<br>ED TAXI RANK IN TUGELA FERRY INTO R33 PASS GI<br>BURG TAXI RANK, RETURN ALONG FORWARD ROUT |                 | NEW HANOVER INTO OLD GREYTOWN ROAD INTO   |
| 12.6 | FROM APPROVE  |  |                 | STLE PASS VOLKSRUST, STANDERTON PASS BALFOUR INTO<br>ND RETURN ALONG THE FORWARD ROUTE IN RESERVE.  |
| 12.7 |   | 0052780 - TUGELA FERRY TO GREYTOWN<br>ED TAXI RANK IN TUGELA FERRY INTO R33 ROADS,   | PASS KEATES DF  | RIFT - INTO GREYTOWN TAXI RANK RETURN ALONG THE SAME  |
| 12.8 |   | 0052781 - TUGELA FERRY TO POMEROY<br>ED TAXI RANK IN TUGELA FERRY INTO R33 AND PR  | OCEED TO POME   | ROY TAXI RANK, RETURN ALONG THE SAME ROUTE.   |
| 12.9 | FROM APPROVE  |  |                 | NEW HANOVER INTO OLD GREYTOWN ROAD INTO N3 DROP OFF<br>ND LOAD PASSENGERS, RETURN ALONG THE FORWARD ROUTE   |

| 1    |   | transport   |                | GAZETTE   |
|------|---|---|----------------|---|
| Q    |   | Department:   |                | LGKZNG48-2023-MAR   |
| -    |   | Transport   |                | REGION: ALL   |
|      | Statistics Statis                                     | Province of KwaZulu-Natal   |                | REGION. ALL   |
| 1)   | Application Nun                                       | nber: APP0151409  | 2)             | Gazette Number: LGKZNG48-2023-MAR   |
| 3)   | Applicant: LP M<br>ID NO. 83031310<br>Association: TU |   | 4)             | Applicant Address:<br>P.O BOX 380<br>TUGELA FERRY<br>3010   |
| 5)   | Existing Licence<br>ID NO. NOT APP                    | Bilder: NOT APPLICABLE  | 6)             | Existing Licence Holder Address:<br>NOT APPLICABLE  |
| 7)   | Type of applicat                                      | ion: NEW OPERATING LICENCE  | 8)             | Operating Licence Number: NOTAVAILABLE  |
| 9)   | Vehicle Type: M                                       | INIBUS  | 10)            | 1 X 15 (SEATED) + 0 (STANDING)  |
| 11)  | Region: UMZINY  | Ϋ́ATHI  |                |   |
| 12.1 | MBANGWENI, OF<br>WITH RETIEF, TU                      | PHATE, OPHATE, THEN TURN LEFT WITH P73 TO R7  | 4, THEN TURN R | A-KOPI, THEN KWAKOPI TURN RIGHT WITH P128 PASS<br>IGHT WITH R74 STRAIGHT TO RETIEF STREET, THEN TURN LEFT<br>TREET TO WEENEN TAXI RANK DROP OFF AND RETURN BACK |
| 12.2 |   |   |                | V R33, TURN RIGHT INTO P1272 PASS SIVIVANENI PICK AND DROP,<br>NI DROP OFF AND PICK UP AND RETURN USING THE SAME ROUTE  |
| 12.3 | FROM APPROVE  | 052777 - TUGELA FERRY TO PIETERMARITZBURG<br>ED TAXI RANK IN TUGELA FERRY INTO R33 PASS GF<br>SURG TAXI RANK, RETURN ALONG FORWARD ROUT |                | NEW HANOVER INTO OLD GREYTOWN ROAD INTO   |
| 12.4 | FROM APPROVE  |   |                | ASTLE PASS VOLKSRUST, STANDERTON PASS BALFOUR INTO<br>AND RETURN ALONG THE FORWARD ROUTE IN RESERVE.  |
| 12.5 |   | 0052780 - TUGELA FERRY TO GREYTOWN<br>ED TAXI RANK IN TUGELA FERRY INTO R33 ROADS,  | PASS KEATES D  | RIFT - INTO GREYTOWN TAXI RANK RETURN ALONG THE SAME  |
| 12.6 |   | 0052781 - TUGELA FERRY TO POMEROY<br>ED TAXI RANK IN TUGELA FERRY INTO R33 AND PRO  | DCEED TO POME  | ROY TAXI RANK, RETURN ALONG THE SAME ROUTE.   |
| 12.7 | FROM APPROVE  |   |                | NEW HANOVER INTO OLD GREYTOWN ROAD INTO N3 DROP OFF<br>AND LOAD PASSENGERS, RETURN ALONG THE FORWARD ROUTE  |

|               |                                    | transport  |  | GAZETTE   |
|---------------|------------------------------------|--|--|---|
| $\mathcal{Q}$ |                                    | Department:  |  | LGKZNG48-2023-MAR   |
| 4             |                                    | Transport<br><b>Province of KwaZulu-Natal</b>  |  | REGION: ALL   |
| 1)            | Application Nu                     | mber: APP0151410   | 2)                                     | Gazette Number: LGKZNG48-2023-MAR   |
| 3)            | Applicant: NS N                    | NDLOVU   | 4)                                     | Applicant Address:  |
|               | ID NO. 7110270                     |  | -,                                     | BOX 387<br>KRANSKOP<br>3268   |
| 5)            | Existing Licence<br>ID NO. NOT API | e Holder: NOT APPLICABLE<br>PLICABLE   | 6)                                     | Existing Licence Holder Address:<br>NOT APPLICABLE  |
| 7)            | Type of applica                    | tion: NEW OPERATING LICENCE  | 8)                                     | Operating Licence Number: NOTAVAILABLE  |
| 9)            | Vehicle Type: N                    | /INIBUS  | 10)                                    | 1 X 15 (SEATED) + 0 (STANDING)  |
| 11)           | Region: UMGUI                      | NGUNDLOVU  |  |   |
| 12.1          | 2202C722068T1                      | 0054174 - KRANSKOP TO PIETERMARITZBURG AN  | ND RETURN                              |   |
|               | R33 TO LEFT M                      | ISPAH R33 DELIVER PASSENGERS TO PIETERMA   | RITZBURG ON R33 I                      | ROM MAIN ROAD TURN RIGHT R74 AND THEN TURN LEFT AHERNS<br>ROAD, PICK AND DROP NEW HANOVER, MPOLWENI UNTIL<br>O MASUKWANA TAXI ASSOCIATION AND RETURN.   |
| 12.2          | 2207KA1205GJ1                      | 10054181 - KRANSKOP TO JOHANNESBURG AND F  | RETURN.                                |   |
|               | WEENEN, JOIN                       | OP TAXI RANK JOIN ALWYN STREET AND TURN R<br>R104 TO N11, FROM N11 TO N3 AND M1 IN JOHAN<br>FO WANDERES TAXI AND RETURN. | NGHT AT MAIN ROAI                      | D STRAIGHT TO R74 TURN RIGHT AT R74 PASS GREYTOWN TO<br>1 JOIN JOE SLOVO STREET TO ANDERSON STREET AND THEN TO  |
| 12.3          |                                    | 10054167 - KRANSKOP TO STANGER AND RETURN  | ۱.                                     |   |
|               | STANGER AT S                       | OP TAXI RANK TO ALWYN STREET AND TURN TO<br>TANGER R74 TURN RIGHT KINGSHAKA ROAD ANI<br>AXI RANK AND RETURN.             | MAIN ROAD, FROM<br>D LEFT LINK ROAD F  | MAIN ROAD TURN LEFT R74 PASS MAPHUMALO STRAIGHT TO<br>FOM LINK ROAD TURN RIGHT TO BALCOMB STREET AND RIGHT  |
| 12.4          | MAIN ROAD AN                       |  |  | TURN RIGHT ALWYN STREET, FROM ALWYN STREET TURN RIGHT<br>ET TURN LEFT MAIKLAND STREET AND TURN RIGHT SARGEANT   |
| 12.5          | 2207KA2206LS1                      | 0054162 - KRANSKOP TO DURBAN AND RETURN:   |  |   |
|               | STANGER. FRO<br>ROAD AND TUR       | M STANGER JOIN N2 STRAIGHT TO DURBAN FRO   | M N2 TURN LEFT TO<br>13 BEREA, TURN RI | I RIGHT TO MAIN ROAD, AND THEN TURN LEFT TO R74 DOWN TO<br>O M41 AND TURN LEFT TO M4, JOIN M17 FROM M4 TO UMNGENI<br>GHT TO WARWICK AVENUE ROM M13 BEREA AND THEN JOIN M4   |
| 12.6          | 2207KA2206WA                       | 10054166 - FROM KRANSKOP TO MANDINI AND RE   | ETURN                                  |   |
|               | R102, FROM R1                      | 02 TOP P415 AND TURN RIGHT TO P459 AND LEF   | T MANDINI TAXI RAN                     | -   |
| 12.7          | ROAD, FROM M                       |  |  | TAXI RANK TURN RIGHT ALWYN STREET AND LEFT TO MAIN<br>NE AND NSUZE AREA TO NKANDLA TURN RIGHT HADEBE STREET   |
| 12.8          | 2207KA2207KA                       | 00054169 - KRANSKOP TO MAPHUMALO AND RETU  | URN.                                   |   |
|               | FROM KRANSK<br>DROP RIGHT TO       | OP TAXI RANK JOIN ALWYN STREET AND RIGHT M<br>O KWAMAPHUMALO. FROM R74 TURN RIGHT D893                                   | MAIN ROAD, FROM M<br>3 TO MAPHUMALO T  | MAIN ROAD TURN LEFT R74 PASS KWAMXHOSA RANK PICK AND<br>AXI RANK AND RETURN.  |
| 12.9          | 2207KA2207KA0                      | 00054178 - KRANSKOP TO NTUNJAMBALI AND RET   | FURN.                                  |   |
|               | AND DROP AND                       | ) RETURN.  |  | EFT TO MAIN ROAD STRAIGHT TO D1338 NTUNJAMBILI RANK PICK  |
| 12.10         | 2207KA2207KA0                      | 00054180 - KRANSKOP TO NDONDONDWANE AND  | RETURN                                 |   |
|               | NDONDONWAN                         | IE TAXI RANK USING D881 AND RETURN - PICK AN   | ND DROP.                               | AD , TAKE LEFT FROM ALWYN AND PASS NTUNJAMBILI TO   |
| 12.11         |                                    | 0054164 - KRANSKOP TO EMPANGENI AND RETUI  |  |   |
|               | P110, TURN LEI<br>RAIL TAXI RAN    | FT TO R102, FROM P110 STRAIGHT TO GINGINDLO  | OVU AND LEFT R66<br>RANK, FROM EMPA    | THEN TURN LEFT TO P74, FROM P74 TURN LEFT AT KWAJIM TO<br>TO RIGHT R102 AGAIN STRAIGHT TO EMPANGENI, AT EMPANGENI<br>MIGENI RAIL TAXI RANK TURN RIGHT TO TANNER ROAD TO MAIN<br>RIGHT TO EMPANGENI TOP RANK AND RETURN. |

|       | transport         Department:         Transport         Province of KwaZulu-Natal  |  | GAZETTE<br>LGKZNG48-2023-MAR<br>REGION: ALL   |
|-------|--|--|---|
| 1)    | Application Number: APP0151411   | 2)                                     | Gazette Number: LGKZNG48-2023-MAR   |
| 3)    | Applicant: NS NDLOVU<br>ID NO. 7110270523087<br>Association: KRANSKOP TAXI ASSOCIATION   | 4)                                     | Applicant Address:<br>P O BOX 387<br>KRANSKOP<br>3268   |
| 5)    | Existing Licence Holder: NOT APPLICABLE<br>ID NO. NOT APPLICABLE   | 6)                                     | Existing Licence Holder Address:<br>NOT APPLICABLE  |
| 7)    | Type of application: NEW OPERATING LICENCE   | 8)                                     | Operating Licence Number: NOTAVAILABLE  |
| 9)    | Vehicle Type: MINIBUS  | 10)                                    | 1 X 15 (SEATED) + 0 (STANDING)  |
| 11)   | Region: UMGUNGUNDLOVU  | -                                      |   |
| 12.1  | 2202C722068T10054174 - KRANSKOP TO PIETERMARITZBURG AM   | ND RETURN                              |   |
|       | FROM KRANSKOP TAXI RANK TURN RIGHT ALWYN STREET AND<br>R33 TO LEFT MISPAH R33 DELIVER PASSENGERS TO PIETERMA<br>PIETERMARITZBURGIN CHURCH STREET AND DELIVER THE PAS | RITZBURG ON R33                        | ROM MAIN ROAD TURN RIGHT R74 AND THEN TURN LEFT AHERNS<br>ROAD, PICK AND DROP NEW HANOVER, MPOLWENI UNTIL<br>O MASUKWANA TAXI ASSOCIATION AND RETURN.                     |
| 12.2  | 2207KA1205GJ10054181 - KRANSKOP TO JOHANNESBURG AND F  | RETURN.                                |   |
|       | FROM KRANSKOP TAXI RANK JOIN ALWYN STREET AND TURN R<br>WEENEN, JOIN R104 TO N11, FROM N11 TO N3 AND M1 IN JOHAN<br>COMMITION INTO WANDERES TAXI AND RETURN.         | RIGHT AT MAIN ROA                      | D STRAIGHT TO R74 TURN RIGHT AT R74 PASS GREYTOWN TO<br>1 JOIN JOE SLOVO STREET TO ANDERSON STREET AND THEN TO  |
| 12.3  | 2207KA22027Q10054167 - KRANSKOP TO STANGER AND RETURM  | N.                                     |   |
|       | FROM KRANSKOP TAXI RANK TO ALWYN STREET AND TURN TO<br>STANGER AT STANGER R74 TURN RIGHT KINGSHAKA ROAD ANI<br>TO STANGER TAXI RANK AND RETURN.                      |  | MAIN ROAD TURN LEFT R74 PASS MAPHUMALO STRAIGHT TO<br>FROM LINK ROAD TURN RIGHT TO BALCOMB STREET AND RIGHT   |
| 12.4  | 2207KA2202C700054172 - KRANSKOP TO GREYTOWN. FROM KRA<br>MAIN ROAD AND TURN RIGHT R74 STRAIGHT TO GREYTOWN FR<br>STREET TO GREYTOWN TAXI RANK AND RETURN.            | ANSKOP TAXI RANK<br>ROM DURBAN STRE    | TURN RIGHT ALWYN STREET, FROM ALWYN STREET TURN RIGHT<br>ET TURN LEFT MAIKLAND STREET AND TURN RIGHT SARGEANT   |
| 12.5  | 2207KA2206LS10054162 - KRANSKOP TO DURBAN AND RETURN:  |  |   |
|       | STANGER. FROM STANGER JOIN N2 STRAIGHT TO DURBAN FRO   | 0M N2 TURN LEFT T<br>13 BEREA, TURN RI | I RIGHT TO MAIN ROAD, AND THEN TURN LEFT TO R74 DOWN TO<br>O M41 AND TURN LEFT TO M4, JOIN M17 FROM M4 TO UMNGENI<br>GHT TO WARWICK AVENUE ROM M13 BEREA AND THEN JOIN M4 |
| 12.6  | 2207KA2206WA10054166 - FROM KRANSKOP TO MANDINI AND RI   | ETURN                                  |   |
|       | FROM KRANSKOP TAXI RANK TO ALWYN STREET FROM ALWYN<br>R102, FROM R102 TOP P415 AND TURN RIGHT TO P459 AND LEF  | T MANDINI TAXI RAI                     | NK AND RETURN.  |
| 12.7  | 2207KA2207EP10054176 - KRANSKOP TO NKANDLA AND RETURN<br>ROAD, FROM MAIN ROAD TURN LEFT P162 PICK AND DROP MAK<br>THEN RIGHT TO NKANDLA TAXI RANK AND RETURN.        |  | TAXI RANK TURN RIGHT ALWYN STREET AND LEFT TO MAIN<br>INE AND NSUZE AREA TO NKANDLA TURN RIGHT HADEBE STREET  |
| 12.8  | 2207KA2207KA00054169 - KRANSKOP TO MAPHUMALO AND RET   | URN.                                   |   |
|       | FROM KRANSKOP TAXI RANK JOIN ALWYN STREET AND RIGHT I<br>DROP RIGHT TO KWAMAPHUMALO. FROM R74 TURN RIGHT D893  | 3 TO MAPHUMALO                         | VAIN ROAD TURN LEFT R74 PASS KWAMXHOSA RANK PICK AND<br>FAXI RANK AND RETURN.   |
| 12.9  | 2207KA2207KA00054178 - KRANSKOP TO NTUNJAMBALI AND RET   | TURN.                                  |   |
|       | AND DROP AND RETURN.   |  | EFT TO MAIN ROAD STRAIGHT TO D1338 NTUNJAMBILI RANK PICK  |
| 12.10 | 2207KA2207KA00054180 - KRANSKOP TO NDONDONDWANE AND  | RETURN                                 |   |
|       | FROM KRANSKOP TAXI RANK TURN RIGHT ALWYN STREET AND<br>NDONDONWANE TAXI RANK USING D881 AND RETURN - PICK AI   | ND DROP.                               | AD , TAKE LEFT FROM ALWYN AND PASS NTUNJAMBILI TO   |
| 12.11 | 2207KA2207XJ10054164 - KRANSKOP TO EMPANGENI AND RETU  | RN                                     |   |
|       |  | OVU AND LEFT R66<br>RANK, FROM EMPA    | TO RIGHT R102 AGAIN STRAIGHT TO EMPANGENI, AT EMPANGENI<br>MGENI RAIL TAXI RANK TURN RIGHT TO TANNER ROAD TO MAIN   |

|      | Depar<br>Trans   | nsport<br>tment:<br>port<br>nce of KwaZulu-Natal  |            | GAZETTE<br>LGKZNG48-2023-MAR<br>REGION: ALL  |
|------|--|---|------------|--|
| 1)   | Application Number: AP   | P0151412  | 2)         | Gazette Number: LGKZNG48-2023-MAR  |
| 3)   | Applicant: C NDAWOND<br>ID NO. 5007305197089<br>Association: TUGELA FE   | E<br>ERRY TAXI ASSOCIATION  | 4)         | Applicant Address:<br>NTSHISJILI PRIMARY SCHOOL<br>TUGELA FERRY<br>3010  |
| 5)   | Existing Licence Holder:<br>ID NO. NOT APPLICABLE  |   | 6)         | Existing Licence Holder Address:<br>NOT APPLICABLE   |
| 7)   | Type of application: NEV   | V OPERATING LICENCE   | 8)         | Operating Licence Number: NOTAVAILABLE   |
| 9)   | Vehicle Type: MINIBUS  |   | 10)        | 1 X 15 (SEATED) + 0 (STANDING)   |
| 11)  | Region: UMZINYATHI   |   |            |  |
| 12.1 | STATION, CARRY ON WIT  |   | S, TURN LI | I R33 PASS CWAKA, PASS POMEROY, PASS HELPMEKAAR POLICE<br>EFT INTO WILSON STREET, TURN WITH VICTORIA STREET, THEN<br>TH PASSENGERS USING THE SAME ROUTE. |
| 12.2 |  |   |            | OSPITAL, PASS NGIDI PICK UP AND DROP OFF PASS CWAKA THEN<br>ENI AND RETURN WITH THE PASSENGERS USING THE SAME  |
| 12.3 | FROM APPROVED TAXI R   | TUGELA FERRY TO PIETERMARITZBURG<br>ANK IN TUGELA FERRY INTO R33 PASS GREYTO'<br>I RANK, RETURN ALONG FORWARD ROUTE IN RI |            | NEW HANOVER INTO OLD GREYTOWN ROAD INTO  |
| 12.4 | FROM APPROVED RANK I   |   |            | STLE PASS VOLKSRUST, STANDERTON PASS BALFOUR INTO<br>ND RETURN ALONG THE FORWARD ROUTE IN RESERVE.   |
| 12.5 | 5 2202DH2202C710052780 - TUGELA FERRY TO GREYTOWN<br>FROM APPROVED TAXI RANK IN TUGELA FERRY INTO R33 ROADS, PASS KEATES DRIFT - INTO GREYTOWN TAXI RANK RETURN ALONG THE SAME<br>ROUTE. |   |            |  |
| 12.6 | 6 2202DH2202DH00052781 - TUGELA FERRY TO POMEROY<br>FROM APPROVED TAXI RANK IN TUGELA FERRY INTO R33 AND PROCEED TO POMEROY TAXI RANK, RETURN ALONG THE SAME ROUTE.                      |   |            |  |
| 12.7 | FROM APPROVED TAXI R   |   |            | NEW HANOVER INTO OLD GREYTOWN ROAD INTO N3 DROP OFF<br>ND LOAD PASSENGERS, RETURN ALONG THE FORWARD ROUTE  |

|      |   | <b>transport</b> Department: Transport Province of KwaZulu-Natal  |               | GAZETTE<br>LGKZNG48-2023-MAR<br>REGION: ALL   |
|------|---|---|---------------|---|
| 1)   | Application Nur                                       | nber: APP0151413  | 2)            | Gazette Number: LGKZNG48-2023-MAR   |
| 3)   | Applicant: SC C<br>ID NO. 80112507<br>Association: TU |   | 4)            | Applicant Address:<br>P.O BOX 380<br>TUGELA FERRY   |
| 5)   | Existing Licence<br>ID NO. NOT APF                    | e Holder: NOT APPLICABLE<br>PLICABLE  | 6)            | 3010<br>Existing Licence Holder Address:<br>NOT APPLICABLE  |
| 7)   | Type of applicat                                      | tion: NEW OPERATING LICENCE   | 8)            | Operating Licence Number: NOTAVAILABLE  |
| 9)   | Vehicle Type: M                                       | IINIBUS   | 10)           | 1 X 15 (SEATED) + 0 (STANDING)  |
| 11)  | Region: UMZIN   | YATHI   |               |   |
| 12.1 | MBANGWENI, O<br>WITH RETIEF, T                        | PHATE, OPHATE, THEN TURN LEFT WITH P73 TO R74   | , THEN TURN R | A-KOPI, THEN KWAKOPI TURN RIGHT WITH P128 PASS<br>IGHT WITH R74 STRAIGHT TO RETIEF STREET, THEN TURN LEFT<br>TREET TO WEENEN TAXI RANK DROP OFF AND RETURN BACK |
| 12.2 | STATION, CARR   |   | OBOTS, TURN L | R33 PASS CWAKA, PASS POMEROY, PASS HELPMEKAAR POLICE<br>EFT INTO WILSON STREET, TURN WITH VICTORIA STREET, THEN<br>ITH PASSENGERS USING THE SAME ROUTE.         |
| 12.3 |   |   |               | / R33, TURN RIGHT INTO P1272 PASS SIVIVANENI PICK AND DROP,<br>II DROP OFF AND PICK UP AND RETURN USING THE SAME ROUTE  |
| 12.4 |   |   |               | OSPITAL, PASS NGIDI PICK UP AND DROP OFF PASS CWAKA THEN<br>ENI AND RETURN WITH THE PASSENGERS USING THE SAME   |
| 12.5 | FROM APPROVE  | 0052777 - TUGELA FERRY TO PIETERMARITZBURG<br>ED TAXI RANK IN TUGELA FERRY INTO R33 PASS GR<br>3URG TAXI RANK, RETURN ALONG FORWARD ROUTE |               | NEW HANOVER INTO OLD GREYTOWN ROAD INTO   |
| 12.6 | FROM APPROVE  |   |               | ASTLE PASS VOLKSRUST, STANDERTON PASS BALFOUR INTO<br>IND RETURN ALONG THE FORWARD ROUTE IN RESERVE.  |
| 12.7 |   | 0052780 - TUGELA FERRY TO GREYTOWN<br>ED TAXI RANK IN TUGELA FERRY INTO R33 ROADS, F  | PASS KEATES D | RIFT - INTO GREYTOWN TAXI RANK RETURN ALONG THE SAME  |
| 12.8 |   | 00052781 - TUGELA FERRY TO POMEROY<br>ED TAXI RANK IN TUGELA FERRY INTO R33 AND PRO   | CEED TO POME  | ROY TAXI RANK, RETURN ALONG THE SAME ROUTE.   |
| 12.9 | FROM APPROVE  |   |               | NEW HANOVER INTO OLD GREYTOWN ROAD INTO N3 DROP OFF<br>IND LOAD PASSENGERS, RETURN ALONG THE FORWARD ROUTE  |

|      |   | <b>transport</b> Department: Transport Province of KwaZulu-Natal  |  | GAZETTE<br>LGKZNG48-2023-MAR<br>REGION: ALL  |
|------|---|---|--|--|
| 1)   | Application Nun   | nber: APP0151414  | 2)   | Gazette Number: LGKZNG48-2023-MAR  |
| 3)   | Applicant: MMT<br>ID NO. 85091159<br>Association: WA  |   | 4)   | Applicant Address:<br>P.O BOX 187<br>WASBANK<br>2920   |
| 5)   | Existing Licence<br>ID NO. NOT APF  | e <b>Holder:</b> NOT APPLICABLE<br><sup>2</sup> LICABLE   | 6)   | Existing Licence Holder Address:<br>NOT APPLICABLE   |
| 7)   | Type of applicat  | tion: NEW OPERATING LICENCE   | 8)   | Operating Licence Number: NOTAVAILABLE   |
| 9)   | Vehicle Type: M   | INIBUS  | 10)  | 1 X 15 (SEATED) + 0 (STANDING)   |
| 11)  | Region: UTHUK   | ELA   |  |  |
| 12.1 | FROM UITVAL T.<br>LEFT TO HELPM<br>BACK TO HELPM<br>CRAWSHAW STI<br>RETURN.<br>ALTERNATIVE: F<br>SGWEJE SECOM<br>EKUNUKENI, TO<br>LYLLE STREET  | IEKAAR ROAD, SGWEJE SECONDARY SCHOOL, BACK TO<br>IÆKAAR ROAD TO EKUVUKENI TO WAAIHOEK NOQHAZA<br>REET, TO LYLLE STREET TURN LEFT TO PLAZA TAXI RAI<br>FROM UITVAL TAXI RANK, ESAMBANENI P361, DOUGLAS<br>IDARY SCHOOL BACK TO HELPMEKAAR ROAD, TURN LE<br>WAAIHOEK NOQHAZA, FITTY PARK, BACK TO HELPMEK<br>AND TURN TO PLAZA TAXI RANK (DROP OFF ONLY) BACI | D HELPMEK,<br>, FITTY PAR<br>NK (DROP O<br>MAWENI HI<br>FT TO SOM<br>AAR ROAD, | ARD DOUGLAS, MAHWENI HIGH SCHOOL, EZIHLABATHINI, TURN<br>AAR ROAD TURN LEFT TO SOMSHOEK VAALKOP, SPANDIKRONI,<br>K, BOCK TO HELMEKAAR ROAD, JOIN N11, STRAIGHT TO<br>FF), BACK LYLLE STREET TO ILLING ROAD TAXI RANK AND<br>GH SCHOOL, EZIHLABATHINI, TURN LEFT TO HELPMEKAAR ROAD,<br>SHOEK, SPANDITHON, BACK TO HELPMEKAAR ROAD, TO<br>STEDVILLE (DROP OFF), STRAIGHT TO CRAWSHAW STREET TO<br>STREET TO ILLINGS ROAD TACXI RANK AND RETURN. |
| 12.2 | 2 2202DH2202DH00055744 - WAAIHOEK TO LADYSMITH<br>FROM WAAIHOEK NOQHAZA, TO HELPMEKAAR ROAD N11, CRAWSHAW, LYLLE STREET, TURN TO PLAZA TAXI RANK (DROP OFF ONLY), BACK TO<br>LYLLE STREET, TO ILLING ROAD TAXI RANK AND RETURN ALONG THE SAME ROUTE.<br>ALTERNATIVE :FROM WAAIHOEK NOQHAZA, TO HELPMEKAAR, TO SHEPSTONE ROAD, TURN LEFT TO FAIRDOUGH STREET, TURN RIGHT TO HYDE<br>STREET INTO C.F.C.C. BACK TO HYDE STREET AND FAIRDOUGH STREET . LEFT TO EGERTON STREET, RIGHT DIAMANA STREET, CONVENT STREET<br>TURN RIGH TO MURCHISON STREET, TURN LEFT TO ALEXANDRAS STREET IND COSDITAL BACK TO ILLING ROAD TAXI RANK AND RETURN ALONG THE SAME ROUTE. (ONLY DROP OFF). |   |  |  |
| 12.3 | FROM EKUVUKE  | 0055741 - EKUVUKENI TO LADYSMITH<br>ENI, TO WAAIHOEK, NOQHAZA, FITTY PARK TO HELPMEI<br>RANK (DROP OFF), AND BACK TO LYLLE STREET, TO ILL   |  | , STRAIGHT TO CRAWSHAW STREET TO LYLLE STREET, TURN<br>T TAXI RANK AND RETURN ALONG THE SAME ROUTE.  |

|      |  | <b>transport</b> Department: Transport Province of KwaZulu-Natal   |   | GAZETTE<br>LGKZNG48-2023-MAR<br>REGION: ALL  |
|------|--|--|---|--|
| 1)   | Application Num  | nber: APP0151415   | 2)  | Gazette Number: LGKZNG48-2023-MAR  |
| 3)   | Applicant: MMT<br>ID NO. 85091159<br>Association: WA   |  | 4)  | Applicant Address:<br>P.O. BOX 187<br>WASBANK<br>2920  |
| 5)   | Existing Licence<br>ID NO. NOT APP   | e Holder: NOT APPLICABLE<br>LICABLE  | 6)  | Existing Licence Holder Address:<br>NOT APPLICABLE   |
| 7)   | Type of applicat   | ion: NEW OPERATING LICENCE   | 8)  | Operating Licence Number: NOTAVAILABLE   |
| 9)   | Vehicle Type: M  | INIBUS   | 10)   | 1 X 15 (SEATED) + 0 (STANDING)   |
| 11)  | Region: UTHUK  | ELA  |   |  |
| 12.1 | FROM UITVAL T/<br>LEFT TO HELPM<br>BACK TO HELPM<br>CRAWSHAW STF<br>RETURN.<br>ALTERNATIVE: F<br>SGWEJE SECON<br>EKUNUKENI, TO<br>LYLLE STREET /   | EKAAR ROAD, SGWEJE SECONDARY SCHOOL, BACK T<br>IEKAAR ROAD TO EKUVUKENI TO WAAIHOEK NOQHAZA<br>REET, TO LYLLE STREET TURN LEFT TO PLAZA TAXI RA<br>ROM UITVAL TAXI RANK, ESAMBANENI P361, DOUGLAS<br>IDARY SCHOOL BACK TO HELPMEKAAR ROAD, TURN LE<br>WAAIHOEK NOQHAZA, FITTY PARK, BACK TO HELPME<br>ND TURN TO PLAZA TAXI RANK (DROP OFF ONLY) BAC | O HELPMEKA<br>A, FITTY PARA<br>NK (DROP O<br>MAWENI HIO<br>EFT TO SOM<br>(AAR ROAD, | ORD DOUGLAS, MAHWENI HIGH SCHOOL, EZIHLABATHINI, TURN<br>AAR ROAD TURN LEFT TO SOMSHOEK VAALKOP, SPANDIKRONI,<br>K, BACK TO HELMEKAAR ROAD , JOIN N11, STRAIGHT TO<br>FF), BACK LYLLE STREET TO ILLING ROAD TAXI RANK AND<br>GH SCHOOL , EZIHLABATHINI, TURN LEFT TO HELPMEKAAR ROAD,<br>SHOEK, SPANDITHON, BACK TO HELPMEKAAR ROAD, TO<br>STEDVILLE (DROP OFF), STRAIGHT TO CRAWSHAW STREET TO<br>STREET TO ILLINGS ROAD TACXI RANK AND RETURN. |
| 12.2 | 2 2202DH2202DH00055744 - WAAIHOEK TO LADYSMITH<br>FROM WAAIHOEK NOQHAZA, TO HELPMEKAAR ROAD N11, CRAWSHAW, LYLLE STREET, TURN TO PLAZA TAXI RANK (DROP OFF ONLY), BACK TO<br>LYLLE STREET, TO ILLING ROAD TAXI RANK AND RETURN ALONG THE SAME ROUTE.<br>ALTERNATIVE :FROM WAAIHOEK NOQHAZA, TO HELPMEKAAR, TO SHEPSTONE ROAD, TURN LEFT TO FAIRDOUGH STREET, TURN RIGHT TO HYDE<br>STREET INTO C.F.C.C, BACK TO HYDE STREET AND FAIRDOUGH STREET, LEFT TO EGERTON STREET, RIGHT DIAMANA STREET, CONVENT STREET<br>TURN RIGHT TO MURCHISON STREET, TURN LEFT TO ALEXANDRA STREET ND CROSS MURCHISON TO PORT ROAD, LEFT TO BATTERY STREET , TO<br>HOSPITAL BACK TO ILLING ROAD TAXI RANK AND RETURN ALONG THE SAME ROUTE. (ONLY DROP OFF). |  |   |  |
| 12.3 | FROM EKUVUKE   | 0055741 - EKUVUKENI TO LADYSMITH<br>:NI, TO WAAIHOEK, NOQHAZA, FITTY PARK TO HELPME<br>RANK (DROP OFF), AND BACK TO LYLLE STREET, TO IL  |   | , STRAIGHT TO CRAWSHAW STREET TO LYLLE STREET, TURN<br>T TAXI RANK AND RETURN ALONG THE SAME ROUTE.  |

|      |   | <b>transport</b><br>Department:<br>Transport<br><b>Province of KwaZulu-Natal</b>  |  | <b>GAZETTE</b><br>LGKZNG48-2023-MAR<br>REGION: ALL  |
|------|---|---|--|---|
| 1)   | Application Nur   | nber: APP0151416  | 2)   | Gazette Number: LGKZNG48-2023-MAR   |
| 3)   | Applicant: ZS N<br>ID NO. 70041056<br>Association: MH   |   | 4)   | Applicant Address:<br>P.O BOX 898<br>LADYSMITH<br>3370  |
| 5)   | Existing Licence<br>ID NO. NOT APP  | e Holder: NOT APPLICABLE<br>PLICABLE  | 6)   | Existing Licence Holder Address:<br>NOT APPLICABLE  |
| 7)   | Type of applicat  | tion: NEW OPERATING LICENCE   | 8)   | Operating Licence Number: NOTAVAILABLE  |
| 9)   | Vehicle Type: M   | INIBUS  | 10)  | 1 X 15 (SEATED) + 0 (STANDING)  |
| 11)  | Region: UTHUK   | ELA   |  |   |
| 12.1 | FROM MHLUMA<br>HLONYANA, STF<br>SCHOOL, LADYS<br>NHLALAKAHLE 1<br>ROAD, TURN LE<br>STREET, INTO G<br>CONVENT STRE | RAIGHT TO WEENEN TAXI RANK (ONLY DROPPING<br>SMITH ROAD, TURN LEFT EZINKANTOLO, KWA SHE<br>MISSION, BACK TO LADYSMITH ROAD, TURN RIG<br>FT TO HELPMEKAAR ROAD, TURN LEFT TO N1 TC<br>SROUP, BACK TO HYDE STREET AND FAIRDOUGH<br>ET (DROP OFF), TURN RIGHT TO MURCHISON STF | NE, MANGWENI, I<br>OF PASSENGERS<br>IZI RESIDENTS, FF<br>HT MAHLABATHIN<br>O SHEPSTONE RO,<br>STREET, TURN LE<br>REET, TURN LEFT | WHLONGAMVULA, LUDIMBI PRIMARY SCHOOL, TURN LEFT<br>ALLOWED ) KWAMANKANDANE, TO NTOKOZWENI PRIMARY<br>ROM EZINKANTOLO BACK TO LADYSMITH ROAD, TURN RIGHT<br>I RESIDENTS NEAR HADEBE RESIDENTS, BACK TO LADYSMITH<br>AD, TURN LEFT TO FAIRDOUGH STREET TURN RIGHT TO HYDE<br>EFT TO EGERTON DRIVE, TURN RIGHT TO DIAMANA STREET,<br>TO ALEXANDRA STREET, TURN RIGHT TO LYLLE STREET, TO<br>D INTO ILLING ROAD TAXI RANK AND RETURN ALONG THE SAME |

|      |   | <b>transport</b> Department: Transport Province of KwaZulu-Natal  |     | GAZETTE<br>LGKZNG48-2023-MAR<br>REGION: ALL   |  |
|------|---|---|-----|---|--|
| 1)   | Application Nun   | <b>iber:</b> APP0151417   | 2)  | Gazette Number: LGKZNG48-2023-MAR   |  |
| 3)   | Applicant: MS N<br>ID NO. 79090356<br>Association: WA   |   | 4)  | Applicant Address:<br>EKUVUKENI AREA<br>LADYSMITH<br>3370   |  |
| 5)   | Existing Licence<br>ID NO. NOT APP  | e Holder: NOT APPLICABLE<br>LICABLE   | 6)  | Existing Licence Holder Address:<br>NOT APPLICABLE  |  |
| 7)   | Type of applicat  | ion: NEW OPERATING LICENCE  | 8)  | Operating Licence Number: NOTAVAILABLE  |  |
| 9)   | Vehicle Type: M   |   | 10) | 1 X 15 (SEATED) + 0 (STANDING)  |  |
| 11)  | Region: UTHUK   | ELA   |     |   |  |
| 12.1 | 1       2202DH2202DH00055740 - UITVAL TO LADYSMITH         FROM UITVAL TAXI RANK, ESAMBENENI, P361 KWAHLATHINI 1&2, THOLENI, SLANFORD DOUGLAS, MAHWENI HIGH SCHOOL, EZIHLABATHINI, TURN LEFT TO HELPMEKAAR ROAD, SGWEJE SECONDARY SCHOOL, BACK TO HELPMEKAAR ROAD TURN LEFT TO SOMSHOEK VAALKOP, SPANDIKRONI, BACK TO HELPMEKAAR ROAD TO EKUVUKENI TO WAAIHOEK NOQHAZA, FITTY PARK, BACK TO HELMEKAAR ROAD, JOIN N11, STRAIGHT TO CRAWSHAW STREET, TO LYLLE STREET TURN LEFT TO PLAZA TAXI RANK (DROP OFF), BACK LYLLE STREET TO ILLING ROAD TAXI RANK AND RETURN.         ALTERNATIVE: FROM UITVAL TAXI RANK, ESAMBANENI P361, DOUGLAS MAWENI HIGH SCHOOL, EZIHLABATHINI, TURN LEFT TO HELPMEKAAR ROAD, TURN LEFT TO SOMSHOEK, SPANDITHON, BACK TO HELPMEKAAR ROAD, TO EKUNUKENI, TO WAAIHOEK NOQHAZA, FITTY PARK, BACK TO HELPMEKAAR ROAD, SGWEJE SECONDARY SCHOOL BACK TO HELPMEKAAR ROAD, TURN LEFT TO SOMSHOEK, SPANDITHON, BACK TO HELPMEKAAR ROAD, TO EKUNUKENI, TO WAAIHOEK NOQHAZA, FITTY PARK, BACK TO HELPMEKAAR ROAD, STREET TO LYLLE STREET TO DIZAZA TAXI RANK (DROP OFF ONLY) BACK TO LYLLE STREET TO ILLING ROAD TACXI RANK AND RETURN. |   |     |   |  |
| 12.2 | FROM WAAIHOEK NOQHAZA, TO HELPMEKAAR ROAD N11, CRAWSHAW, LYLLE STREET, TURN TO PLAZA TAXI RANK (DROP OFF ONLY), BACK TO<br>LYLLE STREET, TO ILLING ROAD TAXI RANK AND RETURN ALONG THE SAME ROUTE.<br>ALTERNATIVE :FROM WAAIHOEK NOQHAZA, TO HELPMEKAAR, TO SHEPSTONE ROAD, TURN LEFT TO FAIRDOUGH STREET, TURN RIGHT TO HYDE<br>STREET INTO C.F.C.C, BACK TO HYDE STREET AND FAIRDOUGH STREET, LEFT TO EGERTON STREET, RIGHT DIAMANA STREET, CONVENT STREET<br>TURN RIGHT TO MURCHISON STREET, TURN LEFT TO ALEXANDRA STREET AND CROSS MURCHISON TO PORT ROAD, LEFT TO BATTERY STREET , TO<br>HOSPITAL BACK TO ILLING ROAD TAXI RANK AND RETURN ALONG THE SAME ROUTE. (ONLY DROP OFF).   |   |     |   |  |
| 12.3 | FROM EKUVUKE  | 0055741 - EKUVUKENI TO LADYSMITH<br>NI, TO WAAIHOEK, NOQHAZA, FITTY PARK TO HELPMEKA<br>RANK (DROP OFF), AND BACK TO LYLLE STREET, TO ILLIN |     | , STRAIGHT TO CRAWSHAW STREET TO LYLLE STREET, TURN<br>T TAXI RANK AND RETURN ALONG THE SAME ROUTE. |  |

|      |  | <b>transport</b> Department: Transport Province of KwaZulu-Natal                           |                              | <b>GAZETTE</b><br>LGKZNG48-2023-MAR<br>REGION: ALL   |
|------|--|--|------------------------------|--|
| 1)   | Application Nun  | nber: APP0151420   | 2)                           | Gazette Number: LGKZNG48-2023-MAR  |
| 3)   | Applicant: S PH<br>ID NO. 71031053<br>Association: ED  |  | 4)                           | Applicant Address:<br>P O BOX 524<br>EDENDALE<br>3217  |
| 5)   | Existing Licence<br>ID NO. 72051405  | e Holder: BJ DUBE<br>542083  | 6)                           | Existing Licence Holder Address:<br>P.O. BOX 11727<br>DORPSPRUIT<br>PIETERMARITZBURG<br>KWA-ZULU NATAL<br>3201   |
| 7)   | Type of applicat   | ion: NORMAL TRANSFER   | 8)                           | Operating Licence Number: LGKZN0403003301  |
| 9)   | Vehicle Type: M  | INIBUS   | 10)                          | 1 X 12 (SEATED) + 0 (STANDING)   |
| 11)  | Region: UMGUN  | IGUNDLOVU  |                              |  |
| 12.1 | 22069B2100H300   | 0049115 - EDENDALE TO PIETERMARITZBURG   |                              |  |
|      | STREET LEFT A<br>DESTINATION A   | TOWN LIBRARY TERMINUS THROUGH GEORGETOWN<br>T RETIEF STREET LEFT AT PIETERMARITZ STREET TO | DESTINATION<br>ET. RIGHT INT | UNICIPAL ROAD 7 TO EDENDALE ROAD. RIGHT INTO LONGMARKET<br>I AT ASMALLS CAR PARK SITE OFF PIETERMARITZ STREET. FROM<br>O LOOP STREET LEFT INTO EDENDALE TO MUNICIPAL ROAD 7<br>IS. |
| 12.2 | 2206952100H300   | 0049117 - EDENDALE TO PIETERMARITZBURG   |                              |  |
|      | ENHLAZATSHE ROUTE<br>FROM TERMINUS AT ENHLAZATSHE THROUGH GEORGETOWN ROAD 5 TO MUNICIPAL ROAD 7 LEFT INTO EDENDALE ROAD RIGHT AT LONGMARKET<br>STREET LEFT AT RETIEF STREET LEFT AT PIETERMARITZ STREET TO DESTINATION POINT AT ASMALLS CAR PARK OFF PIETERMARITZ STREET.<br>FROM DESTINATION ALONG PIETERMARITZ STREET LEFT INTO WEST STREET RIGHT AT LOOP STREET LEFT AT EDENDALE ROAD TO MUNICIPAL<br>ROAD 7 THROUGH GEORGETOWN ROAD 5 TO ENHLAZATSHE TERMINUS. |  |                              |  |
| 12.3 | 2206952100H300   | 0049113 - SMERO TO PIETERMARITZBURG  |                              |  |
|      | RIGHT AT LONG  | MARKET STREET LEFT AT RETIEF STREET LEFT AT PI   | ETERMARITZ                   | . 6 TURN RIGHT TO MUNICIPAL ROAD 7 TO EDENDALE ROAD<br>STREET TO DESTINATION AT ASMAL'S CAR PARK OFF<br>NTO WEST STREET RIGHT AT LOOP STREET LEFT INTO EDENDALE<br>AT WATERWORKS.  |

|          |   | <b>transport</b> Department: Transport Province of KwaZulu-Natal                            |                  | GAZETTE<br>LGKZNG48-2023-MAR<br>REGION: ALL  |
|----------|---|---|------------------|--|
| 1)       | Application Nur                                       | nber: APP0151421  | 2)               | Gazette Number: LGKZNG48-2023-MAR  |
| 3)       | Applicant: TU T<br>ID NO. 64062356<br>Association: OS |   | 4)               | Applicant Address:<br>NO 30 ELM STREET<br>ARBORPARK<br>NEWCASTLE   |
| 5)       | Existing Licence<br>ID NO. NOT APF                    | B Holder: NOT APPLICABLE  | 6)               | 2940<br>Existing Licence Holder Address:<br>NOT APPLICABLE   |
| 7)<br>9) | Type of applicat<br>Vehicle Type: M                   | ion: NEW OPERATING LICENCE  | 8)<br>10)        | Operating Licence Number: NOTAVAILABLE<br>1 X 15 (SEATED) + 0 (STANDING)   |
| 11)      | Region: AMAJU   |   | ,                |  |
| 12.1     | 2100F62100F500  | 047390 - KHUZANI TAXI RANK TO NEWCASTLE (TER  | MINUS STREET     | TAXI RANK) ALTERNATIVE   |
|          | STREET, TURN  |   | TURN LEFT INTO   | STREET, TURN LEFT INTO OSIZ5 STREET, TURN RIGHT INTO OSIZ 2<br>N11 ROAD, TURN RIGHT INTO ALLEN STREET, TURN LEFT INTO<br>TREET TAXI RANK NEWCASTLE AND RETURN. |
| 12.2     | FROM MAKHAN   |   | SHT INTO OSIZ3 S | ,<br>STREET, TURN LEFT OSIZ1, TURN LEFT INTO MR483, TURN RIGHT<br>HARDING STREET, RIGHT INTO ALLEN STREET, LEFT INTO   |
| 12.3     | 2202BS2100F50   | 0047420 - OSIZWENI TOP RANK P209 TO NEWCASTL  | E (TERMINUS ST   | REET TAXI RANK)  |
|          |   | II TOP RANK P209, ONTO P296 STREET, TURN LEFT<br>INTO VOORTREKKER STREET, RIGHT TO TERMINUS |                  | FT INTO N11 ROAD, RIGHT INTO ALLEN STREET, INTO KIRKLAND<br>RANK NEWCASTLE AND RETURN.   |
| 12.4     | 2202822202880   | 0047409 - FROM OSIZWENI TOWNSHIP ALL UNITS TO   |                  |  |

|      |  | <b>transport</b> Department: Transport Province of KwaZulu-Natal  |  | GAZETTE<br>LGKZNG48-2023-MAR<br>REGION: ALL   |
|------|--|---|--|---|
| 1)   | Application Nun  | nber: APP0151353  | 2)   | Gazette Number: LGKZNG48-2023-MAR   |
| 3)   | Applicant: WS L<br>ID NO. 82062456<br>Association: NC  | 50085   | 4)   | Applicant Address:<br>ESKOM NO380<br>MANZANA<br>2952  |
| 5)   | Existing Licence<br>ID NO. NOT APF   | 9 Holder: NOT APPLICABLE<br>LICABLE   | 6)   | Existing Licence Holder Address:<br>NOT APPLICABLE  |
| 7)   | Type of applicat   | ion: NEW OPERATING LICENCE  | 8)   | Operating Licence Number: NOTAVAILABLE  |
| 9)   | Vehicle Type: O  | THER  | 10)  | 1 X 15 (SEATED) + 0 (STANDING)  |
| 11)  | Region: AMAJU  | ЗА  |  |   |
| 12.1 | NO.380 MANZAN<br>STARTING POIN<br>NO.321 MANZAN<br>TO HOUSE NO.2<br>NDANZANA OSIZ<br>OSIZWENI TOWI<br>STRAIGHT URR<br>KWAMAKHANYA<br>STRAIGHT PASS<br>STRAIGHT PASS<br>A ROBOTS TURI<br>DO A U TURN DI<br>DO A U TURN DI | IA OSIZWENI TOWNSHIP PICK UP THREE (3) CHILDF<br>67 MLANZANE OSIZWENI TOWNSHIP PICK UP TWO<br>WWENI TOWNSHIP PICK UP THREE (3) CHILDREN, DI<br>SSHIP PICK UP TWO (2) CHILDREN, DRIVE STRAIGH<br>I LEFT DRIVE STRAIGHT REACH STOP SIGN, TURN<br>PETROL FILLING STATION, DRIVE STRAIGHT TURN<br>5 ETHEKU MALL, DRIVE STRAIGHT REACH 9 MILE R<br>SPAR STORE MADADENI TOWNSHIP REACH STOP | WENI TOWNSHIP<br>REN, DRIVE STRA<br>(2) CHILDREN, DF<br>RIVE STRAIGHT T<br>T TO HOUSE NO.<br>LEFT DRIVE STR/<br>JEFT DRIVE STR/<br>JEFT DRIVE STR/<br>SIGN, TURN RIG<br>HENI SENIOR PRII | WITH TWO CHILDREN, DRIVE STRAIGHT TURN RIGHT TO HOUSE<br>IGHT TURN RIGHT DRIVE STRAIGHT TURN LEFT DRIVE STRAIGHT<br>RIVE STRAIGHT TURN RIGHT DRIVE STRAIGHT TO HOUSE NO.252<br>URN RIGHT DRIVE STRAIGHT TURN LEFT TO HOUSE NO.24589<br>E4594 OSIZWENI TOWNSHIP PICK UP THREE (3) CHILDREN, DRIVE<br>AIGHT REACH STOP SIGN TURN LEFT DRIVE STRAIGHT PASS<br>RAIGHT TURN RIGHT DRIVE STRAIGHT TURN RIGHT, DRIVE<br>T, DRIVE STRAIGHT REACH A ROAD CIRCLE TURN LEFT DRIVE<br>HT DRIVE STRAIGHT REACH A ROAD CIRCLE TURN LEFT DRIVE<br>HT DRIVE STRAIGHT REACH STOP SIGN, DRIVE STRAIGHT REACH<br>WARY SCHOOL GATE MADADENI TOWNSHIP DROP ALL CHILDREN,<br>P THEM AT THEIR HOMES. |

| 2    |  | <b>transport</b> Department: Transport Province of KwaZulu-Natal   |   | <b>GAZETTE</b><br>LGKZNG48-2023-MAR<br>REGION: ALL   |
|------|--|--|---|--|
| 1)   | Application Nun  | nber: APP0151361   | 2)  | Gazette Number: LGKZNG48-2023-MAR  |
| 3)   | Applicant: NS M<br>ID NO. 93053106<br>Association: NC  | 16085  | 4)  | Applicant Address:<br>P.O BOX 8900<br>MADADENI<br>2951   |
| 5)   | Existing Licence<br>ID NO. NOT APF   | B HOIder: NOT APPLICABLE<br>LICABLE  | 6)  | Existing Licence Holder Address:<br>NOT APPLICABLE   |
| 7)   | Type of applicat   | ion: NEW OPERATING LICENCE   | 8)  | Operating Licence Number: NOTAVAILABLE   |
| 9)   | Vehicle Type: O  | THER   | 10)   | 1 X 6 (SEATED) + 0 (STANDING)  |
| 11)  | Region: AMAJU  | 3A   |   |  |
| 12.1 | HOUSE NO. 1943<br>STARTING POIN<br>OSIZWENI TOWN<br>(1) CHILD, DRIVE S'<br>TURN LEFT DRIV<br>RIGHT, DRIVE S'<br>STRAIGHT PASS<br>STRAIGHT REAC<br>LEFT DRIVE STR | SSHIP PICK UP ONE (1) CHILD, DO A U-TURN DRIVE STR.<br>E STRAIGHT TURN LEFT DRIVE STRAIGHT TURN LEFT TO<br>RAIGHT TURN LEFT TO HOUSE NO. 1844 BLAAUBOSCH,<br>/E STRAIGHT TURN LEFT TO HOUSE NO. 1804 BLAAUBOS<br>IRAIGHT PASS THEKU PLAZZA DRIVE STRAIGHT REACH<br>TWO (2) ROBOTS, DRIVE STRAIGHT TURN LEFT, DRIVE | WITH ONE (<br>AIGHT TO H<br>D HOUSE NC<br>OSIZWENI<br>SCH, OSIZW<br>ROBOT, DF<br>STRAIGHT<br>DRIVE STRA<br>RIMARY SCH | 1) CHILD, DRIVE STRAIGHT TO HOUSE NO.1941 BLAAUBOSCH,<br>OUSE NO.1945 BLAAUBOSCH, OSIZWENI TOWNSHIP PICK UP ONE<br>1903 BLAAUBOSCH, OSIZWENI TOWNSHIP PICK UP ONE (1)<br>TOWNSHIP PICK UP ONE (1) CHILD, DO A U-TURN DRIVE STRAIGHT<br>ENI TOWNSHIP PICK UP ONE (1) CHILD, DRIVE STRAIGHT TURN<br>RIVE STRAIGHT PASS TWO (2) ROBOTS, TURN LEFT DRIVE<br>REACH A BEND DRIVE STRAIGHT REACH ROBOTS, DRIVE<br>IGH REACH STOP SIGN, DRIVE STRAIGHT REACH ROBOTS, TURN<br>IOOL DROP ALL LEARNERS, THEN DRIVE BACK HOME. |

|      | transport<br>Department:<br>Transport<br>Province of KwaZulu-Natal   |   | GAZETTE<br>LGKZNG48-2023-MAR<br>REGION: ALL   |
|------|--|---|---|
| 1)   | Application Number: APP0151356   | 2)  | Gazette Number: LGKZNG48-2023-MAR   |
| 3)   | Applicant: PT NKOSI<br>ID NO. 8503070769083<br>Association: NOT AVAILABLE  | 4)  | Applicant Address:<br>6395 OSIZWENI<br>MADADENI<br>2940   |
| 5)   | Existing Licence Holder: NOT APPLICABLE<br>ID NO. NOT APPLICABLE   | 6)  | Existing Licence Holder Address:<br>NOT APPLICABLE  |
| 7)   | Type of application: NEW OPERATING LICENCE   | 8)  | Operating Licence Number: NOTAVAILABLE  |
| 9)   | Vehicle Type: MINIBUS  | 10)   | 1 X 13 (SEATED) + 0 (STANDING)  |
| 11)  | Region: AMAJUBA  |   |   |
| 12.1 | KZPRERC2904340 - SCHOLARS AND THEIR PERSONAL EFFECTS:<br>HOUSE NO.6395 OSIZWENI TOWNSHIP TO S.E VAWDA PRIMARY SC<br>STARTING POINT HOUSE NO.6395 OSIZWENI TOWNSHIP, DRIVE STT<br>SIGN TURN LEFT, DRIVE STRAIGHT TO HOUSE NO.1024 OSIZWENI T<br>HOUSE NO.1100 OSIZWENI TOWNSHIP PICK UP TWO (2) CHILDREN,<br>CHILD, DO A U-TURN DRIVE STRAIGHT TURN LEFT DRIVE STRAIGHT<br>STRAIGHT TURN LEFT DRIVE STRAIGHT TURN LEFT DRIVE STRAIGHT<br>STRAIGHT TURN LEFT DHOUSE NO.411 OSIZWENI TOWNSI<br>LEFT DRIVE STRAIGHT TURN LEFT TO HOUSE NO.900 OSIZWENI TO<br>TOWNSHIP PICK UP TWO (2) CHILDREN, DRIVE STRAIGHT TURN LEF<br>OSIZWENI TOWNSHIP PICK UP ONE (1) CHILD, DRIVE STRAIGHT TURN<br>STRAIGHT PASS TWO ROBORTS DRIVE STRAIGHT PASS MATHUKUZ<br>REACH A ROBORT, DRIVE STRAIGHT PASS NEWCASTLE CASINO AM<br>REACH STOP SIGN, TURN LEFT DRIVE STRAIGHT PASC SAUTHOR STRAIGHT<br>REACH STOP SIGN, TURN LEFT DRIVE STRAIGHT PASC MATHUKUZ<br>REACH STOP SIGN, TURN LEFT DRIVE STRAIGHT PASC MATHUKUZ<br>REACH STOP SIGN, TURN LEFT DRIVE STRAIGHT PASC MATHUKUZ<br>REACH TO SIZWE STOP SIGN TURN STRAIGHT PASC NEWCASTLE CASINO AM<br>REACH A ROBORT, DRIVE STRAIGHT PASC NEWCASTLE CASINO AM | RAIGHT TURN LE<br>TOWNSHIP PICK<br>DRIVE STRAIGH<br>T TURN LEFT TO<br>J.302 OSIZWENI<br>HIP PICK UP ONE<br>DWNSHIP PICK U<br>FT DRIVE STRAIG<br>RN LEFT DRIVE STRAIG<br>A PETROL FILLI<br>ND MALL TURN L<br>N, DRIVE STRAIG<br>J. THEN DRIVE BA | UP THREE (3) CHILDREN, DRIVE STRAIGHT TURN RIGHT TO<br>IT TO HOUSE NO.1125 OSIZWENI TOWNSHIP PICK UP ONE (1)<br>HOUSE NO.1314 OSIZWENI TOWNSHIP PICK UP ONE (1), DRIVE<br>TOWNSHIP PICK UP ONE (1) CHILD, DRIVE STRAIGHT TURN LEFT<br>E (1) CHILD, DRIVE STRAIGHT TURN RIGHT DRIVE STRAIGHT TURN<br>P ONE (1) CHILD. DRIVE STRAIGHT TO HOUSE NO.1010 OSIZWENI<br>GHT TURN LEFT DRIVE STRAIGHT, TURN LEFT TO HOUSE NO.245<br>STRAIGHT REACH NINE MILE ROBORT, TURN LEFT DRIVE<br>ING STATION DRIVE STRAIGHT REACH A BEND DRIVE STRAIGHT<br>EFT, DRIVE STRAIGHT PASS ROAD CIRCLE, DRIVE STRAIGHT<br>GHT TO REACH A ROBORT TURN LEFT DRIVE STRAIGHT, TURN<br>ACK HOME. |

|      |   | <b>transport</b> Department: Transport Province of KwaZulu-Natal  |  | <b>GAZETTE</b><br>LGKZNG48-2023-MAR<br>REGION: ALL  |
|------|---|---|--|---|
| 1)   | Application Nun   | nber: APP0151354  | 2)   | Gazette Number: LGKZNG48-2023-MAR   |
| 3)   | Applicant: WN C<br>ID NO. 89103004<br>Association: NC   | 96082   | 4)   | Applicant Address:<br>3443 SHABALALA STAND<br>OSIZWENI<br>2951  |
| 5)   | Existing Licence<br>ID NO. NOT APP  | B Holder: NOT APPLICABLE<br>LICABLE   | 6)   | Existing Licence Holder Address:<br>NOT APPLICABLE  |
| 7)   | Type of applicat  | ion: NEW OPERATING LICENCE  | 8)   | Operating Licence Number: NOTAVAILABLE  |
| 9)   | Vehicle Type: M   | INIBUS  | 10)  | 1 X 15 (SEATED) + 0 (STANDING)  |
| 11)  | Region: AMAJU   | BA  |  |   |
| 12.1 | HOUSE NO 3443<br>STARTING POIN<br>CHILDREPOIN<br>STRAIGHT TURN<br>UP TWO (2) CHIL<br>NO.6122 OSULO<br>CHILDERN, DRIN<br>STRAIGHT TURN<br>URN LEFT, DRI<br>REACH NINE MII<br>SIGN, TURN LEFT<br>BACK HOME. | /E STRAIGHT TURN RIGHT DRIVE STRAIGHT TO HOUSE<br>I LEFT DRIVE STRAIGHT, TURN LEFT DRIVE STRAIGHT T<br>D.REN, DRIVE STRAIGHT TURN LEFT DRIVE STRAIGHT TURN<br>ENI TOWNSHIP PICK UP ONE (1), DRIVE STRAIGHT TURN<br>VE STRAIGHT TURN LEFT DRIVE STRAIGHT TO HOUSE N<br>I LEFT DRIVE STRAIGHT TO HOUSE NO.7323 OSIZWEMI<br>VE STRAIGHT TURN LEFT, DRIVE STRAIGHT TURN RIGH<br>LE ROBORT DRIVE STRAIGHT, REACH BREWERY CIRCLE<br>ROBORT DRIVE STRAIGHT, REACH BREWERY CIRCLE | IVE STRAIGH<br>NO.3525 OSI<br>TURN RIGHT<br>FURN LEFT D<br>RIGHT TO<br>NO.7200 OSI2<br>TOWNSHIP F<br>IT, DRIVE ST<br>E AT MADAD<br>MELANI PRII | TT TO HOUSE NO.3477 OSIZWENI TOWNSHIP PICK UP THREE (3)<br>IZWENI TOWNSHIP PICK UP THREE (3) CHILDREN, DRIVE<br>DRIVE STRAIGHT TO HOUSE NO.5100 OSIZWENI TOWNSHIP PICK<br>RIVE STRAIGHT TO HOUSE NO.5158 OSIZWENI TOWNSHIP PICK<br>STRAIGHT TURN LEFT DRIVE STRAIGHT TURN RIGHT TO HOUSE<br>HOUSE NO.7139 OSIZWENI TOWNSHIP PICK UP TWO (2)<br>ZWENI TOWNSHIP PICK UP ONE (1) CHILD, DO A U-TURN DRIVE<br>PICK UP TWO (2) CHILDREN DO A U-TURN DRIVE BACK STRAIGHT<br>RAIGHT PASS SIZAKANCANE PRIMARY SCHOOL, DRIVE STRAIGHT<br>ENI TOWNSHIP TURN RIGHT DRIVE STRAIGHT, REACH A STOP<br>MARY SCHOOL GATE DROP OFF ALL LEARNERS, THEN DRIVE<br>DP THEM AT THEIR HOMES. |

|      |  | <b>transport</b><br>Department:<br>Transport<br><b>Province of KwaZulu-Natal</b>  |                | <b>GAZETTE</b><br>LGKZNG48-2023-MAR<br>REGION: ALL   |
|------|--|---|----------------|--|
| 1)   | Application Nun  | nber: APP0151424  | 2)             | Gazette Number: LGKZNG48-2023-MAR  |
| 3)   | Applicant: TU TH<br>ID NO. 64062356<br>Association: OS |   | 4)             | Applicant Address:<br>P O BOX 16331<br>ARBORPARK<br>NEWCASTLE<br>KWAZULU-NATAL   |
|      |  |   |                | 2940   |
| 5)   | Existing Licence<br>ID NO. NOT APP                     | B Holder: NOT APPLICABLE  | 6)             | Existing Licence Holder Address:<br>NOT APPLICABLE   |
| 7)   | Type of applicat                                       | ion: NEW OPERATING LICENCE  | 8)             | Operating Licence Number: NOTAVAILABLE   |
| 9)   | Vehicle Type: M  | INIBUS  | 10)            | 1 X 15 (SEATED) + 0 (STANDING)   |
| 11)  | Region: AMAJUE   | ЗА  |                |  |
| 12.1 | 2100F62100F500   | 047392 - OSIZWENI POST OFFICE TO NEWCASTLE (T   | ERMINUS STRE   | EET TAXI RANK)   |
|      | LEFT INTO MR48   |   |                | TURN RIGHT INTO OB 2 STREET, TURN LEFT OSIZ 1 STREET, TURN<br>NTO KIRKLAND STREET, TURN RIGHT INTO VOORTREKKER STREET                              |
| 12.2 | 2100F62100F500   | 047414 - DICKS FARM (MR483) TO NEWCASTLE (TER   | MINUS STREET   | TAXI RANK)   |
|      | INTO HARDING S   |   |                | LS STREET, TURN RIGHT INTO HARDWICK STREET, TURN LEFT<br>, RIGHT INTO VOORTREKKER STREET, RIGHT INTO TERMINUS                                      |
| 12.3 | 2100F62100F500   | 047424 - MAKHANYA TAXI RANK OA75 TO NEWCASTI  | E (TERMINUS    | STREET)  |
|      | INTO ALBERT W  | A TAXI RANK IN OSIZWENI ALONG OA75, TURN RIGH<br>ESSELS STREET, TURN RIGHT INTO HARDWICK STR<br>ET, RIGHT INTO VOORTREKKER STREET TO TERMIN | EET, LEFT INTO | STREET, TURN LEFT OSIZ1, TURN LEFT INTO MR483, TURN RIGHT<br>) HARDING STREET, RIGHT INTO ALLEN STREET, LEFT INTO<br>XI RANK NEWCASTLE AND RETURN. |
| 12.4 | 2202BS2100F500   | 0047413 - OSIZWENI POST OFFICE TO NEWCASTLE (T  | ERMINUS STR    | EET TAXI RANK)   |
|      | STREET, TURN L   |   | EFT INTO N11,  | EET, TURN RIGHT INTO OB2 STREET, TURN LEFT INTO OSIZ1<br>TURN RIGHT INTO ALLEN STREET, LEFT INTO KIRKLAND STREET,<br>LE AND RETURN.                |
| 12.5 | 2202BS2100F500   | 0047420 - OSIZWENI TOP RANK P209 TO NEWCASTLE   | (TERMINUS ST   | IREET TAXI RANK)   |
|      |  | I TOP RANK P209, ONTO P296 STREET, TURN LEFT IN<br>INTO VOORTREKKER STREET, RIGHT TO TERMINUS   |                | FT INTO N11 ROAD, RIGHT INTO ALLEN STREET, INTO KIRKLAND<br>RANK NEWCASTLE AND RETURN.   |
|      |  | 0047409 - FROM OSIZWENI TOWNSHIP ALL UNITS TO   |                |  |

|      |   | <b>transport</b> Department: Transport Province of KwaZulu-Natal  |   | GAZETTE<br>LGKZNG48-2023-MAR<br>REGION: ALL   |
|------|---|---|---|---|
| 1)   | Application Nun   | <b>iber:</b> APP0151425   | 2)  | Gazette Number: LGKZNG48-2023-MAR   |
| 3)   | Applicant: TU TH<br>ID NO. 64062356<br>Association: OS          |   | 4)  | Applicant Address:<br>P O BOX 16331<br>ARBORPARK<br>NEWCASTLE<br>KWAZULU-NATAL  |
| 5)   | Existing Licence<br>ID NO. NOT APP                              | B Holder: NOT APPLICABLE  | 6)  | 2940<br>Existing Licence Holder Address:<br>NOT APPLICABLE  |
| 7)   | Type of applicat  | ion: NEW OPERATING LICENCE  | 8)  | Operating Licence Number: NOTAVAILABLE  |
| 9)   | Vehicle Type: M   | INIBUS  | 10)   | 1 X 15 (SEATED) + 0 (STANDING)  |
| 11)  | Region: AMAJUE  | 3A  |   |   |
| 12.1 | FROM KHUZANI<br>STREET, TURN<br>KIRKLAND STRE<br>2100F62100F500 | LEFT INTO P296 STREET, TURN LEFT INTO MR483, TURN<br>ET, RIGHT INTO VOORTREKKER STREET, RIGHT INTO TE<br>047414 - DICKS FARM (MR483) TO NEWCASTLE (TERMINU  | TO OSIZ 8<br>LEFT INTC<br>RMINUS S<br>JS STREET | STREET, TURN LEFT INTO OSIZ5 STREET, TURN RIGHT INTO OSIZ 2<br>N11 ROAD, TURN RIGHT INTO ALLEN STREET, TURN LEFT INTO<br>TREET TAXI RANK NEWCASTLE AND RETURN.                      |
|      | INTO HARDING S<br>STREET TAXI RA                                | STREET, RIGHT INTO ALLEN STREET, LEFT INTO KIRKLAN<br>NK NEWCASTLE AND RETURN   | ID STREET                                       | , RIGHT INTO VOORTREKKER STREET, RIGHT INTO TERMINUS  |
| 12.3 | FROM UMNDOZO  | 047415 - UMNDOZO VILLAGE (MR483) TO NEWCASTLE (TE<br>D VILLAGE MR483, TURN LEFT INTO N11 ROAD RIGHT INT<br>STREET, RIGHT INTO TERMINUS STREET TAXI RANK NEV | O ALLEN S                                       | GTREET, LEFT INTO KIRKLAND STREET, RIGHT INTO   |
| 12.4 | FROM MAKHANY<br>STREET, TURN<br>INTO ALBERT W                   | RIGHT INTO OB77 STREET, TURN RIGHT INTO OB2 STREE   | RIGHT INT<br>ET, TURN L<br>TURN LEF             | O OA23 STREET, TURN RIGHT INTO OA1 STREET, TURN LEFT OSIZ3<br>.EFT INTO OSIZ1 STREET, TURN LEFT INTO MR483, TURN RIGHT<br>T INTO HARDING STREET, RIGHT INTO ALLEN STREET, LEFT INTO |
| 12.5 | FROM OSIZWEN<br>HARDING STREE                                   |   | T INTO ALI                                      | REET TAXI RANK)<br>SERT WESSELS STREET, RIGHT INTO HARDWICK, LEFT INTO<br>HT INTO VOORTREKKER STREET, RIGHT INTO TERMINUS STREET  |
| 12.6 | FROM OSIZWEN  |   | MR483, LE                                       | FT INTO N11 ROAD, RIGHT INTO ALLEN STREET, INTO KIRKLAND  |
| 40.5 |   | INTO VOORTREKKER STREET, RIGHT TO TERMINUS STR  |   |   |
| 12.7 | 2202BS2202BR0   | 0047409 - FROM OSIZWENI TOWNSHIP ALL UNITS TO MAE   | DADENI TO                                       | WNSHIP ALL SECTIONS AND RETURN.   |

| 2    |  | transport<br>Department:<br>Transport  |                | GAZETTE<br>LGKZNG48-2023-MAR<br>REGION: ALL  |
|------|--|--|----------------|--|
|      | All Static Long Static   | Province of KwaZulu-Natal  |                |  |
| 1)   | Application Num  | <b>ber:</b> APP0151428   | 2)             | Gazette Number: LGKZNG48-2023-MAR  |
| 3)   | Applicant: MP M<br>ID NO. 88033156<br>Association: KLI   |  | 4)             | Applicant Address:<br>P.O.BOX 3058<br>LADYSMITH<br>3370  |
| 5)   | Existing Licence<br>ID NO. NOT APP   | • Holder: NOT APPLICABLE<br>LICABLE  | 6)             | Existing Licence Holder Address:<br>NOT APPLICABLE   |
| 7)   | Type of applicat   | ion: NEW OPERATING LICENCE   | 8)             | Operating Licence Number: LGKZN0303001231  |
| 9)   | Vehicle Type: M  | INIBUS   | 10)            | 1 X 15 (SEATED) + 0 (STANDING)   |
| 11)  | Region: UTHUK  | ELA  |                |  |
| 12.1 | 1 2202DK2100BF00051105 - BURFORD TO LADYSMITH/EMNAMBITHI<br>FROM APPROVED TAXI RANK AT BURFORD - ESIDAKENI, TURN LEFT OR RIGHT INTO 287 AND PROCEED ALONG D287 INTO SGODIPHOLA, LOAD AND<br>OFFLOAD ALONG D287 AND TURN RIGHT INTO DRIEFONTEIN ROAD AND TURN RIGHT INTO NEWCASTLE ROAD N11.TURN LEFT INTO THOMPSON<br>ROAD AND PROCEED WITH THOMPSON ROAD INTO ILLING ROAD, OFFLOAD, TURN RIGHT INTO ALFRED STREET ALONG SALLFRED STREET AND<br>TURN LEFT INTO MURCHISON STREET ALONG MURCHINSON OFFLOAD AND TURN LEFT INTO KING STREET AND TURN LEFT INTO LYELL STREET AND<br>TURN RIGHT INTO LYELL STREET TAXI RANK AND RETURN TO ILLING ROAD.<br>ALTERNATIVE:<br>FROM ALFRED STREET TURN LEFT INTO CRAWSHAW ROAD INTO CRAWSHAW ROAD INTO LYELL STREET ALONG LYELL STREET TURN LEFT INTO<br>LYELL STREET TAXI RANK, AND RETURN TO ILLING ROAD TAXI RANK. |  |                |  |
| 12.2 | 2202DH2202DH0  | 0051141 - CONDITIONS/RESTRICTIONS  |                |  |
|      | PASSENGERS M   | AY BE PICKED UP AND/OR SET DOWN ONLY AT DES  | IGNATED TAXI I | RANK OR TAXI STOP, WHICH SHALL EXCLUDE BUS STOPS.  |
|      |  | D TRIP TO DURBAN, NEWCASTLE, DUNDEE, COLENS<br>AL OF KLIPRIVER UNTIL REACHING THE DESTINATIO |                | NO PASSENGERS MAY BE PICKED UP ENROUTE FROM LEAVING  |
|      | ON THE RETURN  | N TRIP TO KKLIPRIVER, NO PASSENGERS MAY BE SE  | T DOWN UNTIL   | REACHING THE MAGISTERIAL DISTRICT OF KLIPRIVER.  |
|      |  | KING ON PRIVATE PROPERTY IS NOT PERMITTED WI<br>BEFORE ISSUE OPERATING LICENCE.              | THOUT PERMIS   | SION OF THE LANDLORD, A COPY OF WHICH MUST BE SUPPLIED   |
|      |  | THE PICKING UP OR SETTING DOWN OF PASSENGE   |                | COMMON ROUTE, AS CONTEMPLATED BY SECTION 88 (2) (B) OF<br>OUTE IS NOT PERMITTED. A COPY OF SUCH AGREEMENT MUST   |
|      |  | THER ON -STREET OR OFF-STREET, ONLY THE TAXI<br>/EHICLES MUST HOLD ELSEWHERE AT DESIGNATED   |                | ACCOMMODATED IN THE DEMARCATED AREA MAY OCCUPY THE AS.   |
|      | RANK PERMITS (<br>TOWNS AND CIT  |  | N RESPECT OF   | ALL RANKS IN MUNICIPAL ARREARS, IN PARTICULAR MAJOR  |
|      | GOOD FAITH AN<br>CONFLICT DUE  | D THAT SUCH ROUTE WILL BE INVALID SHOULD IT T  | RANSPIRE THA   | ONDITION THAT IT HAS BEEN APPROVED AND ALLOCATED IN<br>T THE ROUTE OR PORTION THEREOF WILL, OR HAS CAUSED<br>INFORMATION SUPPLIED TO THE BOARD OR AS A RESULT OF AN<br>E BOARD FOR CORRECTION. |
|      | THE VEHICLE MU   | JST BE COVERED BY MOTOR VEHICLE INSURANCE  | AS WELL AS PE  | RSONAL LIABILITY INSURANCE.  |

|      | transport<br>Department:<br>Transport<br>Province of KwaZulu-Natal   |  | GAZETTE<br>LGKZNG48-2023-MAR<br>REGION: ALL  |
|------|--|--|--|
| 1)   | Application Number: APP0151429   | 2)   | Gazette Number: LGKZNG48-2023-MAR  |
| 3)   | Applicant: BR HLATSHWAYO<br>ID NO. 7912015338089<br>Association: NOT AVAILABLE   | 4)   | Applicant Address:<br>B3613 INKEZO ROAD<br>EZAKHENI<br>3381  |
| 5)   | Existing Licence Holder: NOT APPLICABLE<br>ID NO. NOT APPLICABLE   | 6)   | Existing Licence Holder Address:<br>NOT APPLICABLE   |
| 7)   | Type of application: NEW OPERATING LICENCE   | 8)   | Operating Licence Number: NOTAVAILABLE   |
| 9)   | Vehicle Type: MINIBUS  | 10)  | 1 X 14 (SEATED) + 0 (STANDING)   |
| 11)  | Region: UTHUKELA   |  |  |
| 12.1 | KZPRERC2904046 - SCHOLARS AND THEIR PERSONAL EFFECTS:<br>HOUSE B3613, MOLONDELO STREET, EZAKHENI TO LIMIT HILL PRIMAR?<br>FROM MOLONDELO STREET HOUSE B3613, EZAKHENI TURN LEFT TO M<br>CHILDREN STRAIGHT TO IVIMBELA ROAD HOUSE A10 AND JOIN AGAIN<br>UMLAHLANKOSI ROAD ALSO CALLED UMZIKI STREET HOUSE NO.25202<br>STREET TURN LEFT JOIN ISIZINGI ROAD TURN AGAIN LEFT AND DION J<br>JOLI STREET BACK TO ISWAZI ROAD TURN RIGHT AND TURN LEFT STR<br>MCIISHENI-PRIMARY SCHOOL, TURN LEFT WITH LALELANI STREET JOI<br>TURN RIGHT AGAIN OF NDLANZI STREET DOWN TO DD SECTION TAKE<br>BUS DEPORT WHICH I PICK UP 10 CHILDREN J JOIN THE MAIN ROOD AG<br>MANCANAKAZANA FROM THERE I PICK UP 5 OTHER SCHOLARS AT ST<br>LIMITHILL PRIMARY SCHOOL WHEREBY I MAKE MY FIRST TURN TO THI<br>TURN RIGHY ON THE SECOND AVENUE, I CONTINUE WITH MY DRIVE TT<br>OFF 5 SCHOLARS AT LIMITHILL PRIMARY SCHOOL, IN THE AFTERNOON<br>ST CHADS 2000 WHERE BY I DROP OFF 5 PUPIL AT THEIR HOMES AND<br>WHERE BY I TURN RIGHT AT HELPMEKAAR AND EZAKHENI MAIN ROAD<br>MANCANAKAZANA SCHOOL NO I PICK UP 11 CHILDREN AND DRIVE TC<br>THEIR HOMES EZAKHENI TO DROP OFF AT B.C.D SECTION. | IOKANI ROAI<br>ISWAZI ROA<br>PICK UP 2 C<br>OMELO ROA<br>AAIGHT UP T<br>N INGONYAM<br>THE GRAVEI<br>GAIN I THEN,<br>CHADS 2000<br>RD AENUE A<br>HEN TURN LE<br>I FROM LIMIT<br>THEN I JOIN<br>AND CONTIF | D TURN RIGHT WITH MKHONGI STREET AND RETURN TO<br>CHILDREN BACK TO MAIN ROAD MKHONGI STREET JOIN ISILULU<br>D HOUSE 3203 PICK UP 2 CHILDREN AND TURN RIGHT AND JOIN<br>O LITHEBE ROAD JOIN MABASO STREET DROP OFF 4 CHILDREN AT<br>IA STREET AND DRIVE AND TURN RIGHT AT NKONJONE ROAD<br>L ROAD TO DD SECTION OF HOUSE DD2417 WHICH IS NEAR THE<br>JOIN THE MPUNZINI ROAD TO DROP OFF 11 CHILDREN AT<br>AREA FROM THEIR HOMES AND TAKE HALPMAKAAR ROAD TO<br>ND DRIVE STRAIGHT AND A TURN ON THE FOURT STREET THEN<br>FT ON THE SCHOOL STREET WHICH LEADS TO THE GATE I DROP<br>HILL PRIMARY SCHOOL I JOIN HELPMEKAAR ROAD STRAIGHT TO<br>HELPMEKAAR ROAD AGAIN TO MANCANAKAZANE SCHOOL<br>UVE WITH WY DRIVE UNTIL I TAKE A RIGHT TURN TO REACH THE |

|      |   | <b>transport</b> Department: Transport Province of KwaZulu-Natal   |              | GAZETTE<br>LGKZNG48-2023-MAR<br>REGION: ALL  |
|------|---|--|--------------|--|
| 1)   | Application Nun                                       | nber: APP0151430   | 2)           | Gazette Number: LGKZNG48-2023-MAR  |
| 3)   | Applicant: LM M<br>ID NO. 73032954<br>Association: TU |  | 4)           | Applicant Address:<br>P.O BOX 123<br>TUGELA FERRY<br>3010  |
| 5)   | Existing Licence<br>ID NO. NOT APP                    | • Holder: NOT APPLICABLE<br>'LICABLE   | 6)           | Existing Licence Holder Address:<br>NOT APPLICABLE   |
| 7)   | Type of applicat                                      | ion: NEW OPERATING LICENCE   | 8)           | Operating Licence Number: NOTAVAILABLE   |
| 9)   | Vehicle Type: M                                       |  | 10)          | 1 X 15 (SEATED) + 0 (STANDING)   |
| 11)  | Region: UMZINY  | ΆΤΗΙ   |              |  |
| 12.1 | MBANGWENI, OF<br>WITH RETIEF, TU                      |  | HEN TURN RI  | V-KOPI, THEN KWAKOPI TURN RIGHT WITH P128 PASS<br>GHT WITH R74 STRAIGHT TO RETIEF STREET, THEN TURN LEFT<br>TREET TO WEENEN TAXI RANK DROP OFF AND RETURN BACK |
| 12.2 | STATION, CARR   |  | OTS. TURN L  | R33 PASS CWAKA, PASS POMEROY, PASS HELPMEKAAR POLICE<br>EFT INTO WILSON STREET, TURN WITH VICTORIA STREET, THEN<br>TH PASSENGERS USING THE SAME ROUTE.         |
| 12.3 |   |  |              | I R33, TURN RIGHT INTO P1272 PASS SIVIVANENI PICK AND DROP,<br>II DROP OFF AND PICK UP AND RETURN USING THE SAME ROUTE   |
| 12.4 |   |  |              | OSPITAL, PASS NGIDI PICK UP AND DROP OFF PASS CWAKA THEN<br>ENI AND RETURN WITH THE PASSENGERS USING THE SAME  |
| 12.5 | FROM APPROVE  | 1052777 - TUGELA FERRY TO PIETERMARITZBURG<br>ED TAXI RANK IN TUGELA FERRY INTO R33 PASS GREY<br>SURG TAXI RANK, RETURN ALONG FORWARD ROUTE IN |              | NEW HANOVER INTO OLD GREYTOWN ROAD INTO  |
| 12.6 | FROM APPROVE  |  |              | STLE PASS VOLKSRUST, STANDERTON PASS BALFOUR INTO  |
| 12.7 |   | 0052780 - TUGELA FERRY TO GREYTOWN<br>ED TAXI RANK IN TUGELA FERRY INTO R33 ROADS, PAS   | SS KEATES DI | RIFT - INTO GREYTOWN TAXI RANK RETURN ALONG THE SAME   |
| 12.8 |   | 0052781 - TUGELA FERRY TO POMEROY<br>ED TAXI RANK IN TUGELA FERRY INTO R33 AND PROCE   | ED TO POME   | ROY TAXI RANK, RETURN ALONG THE SAME ROUTE.  |
| 12.9 | FROM APPROVE  |  |              | NEW HANOVER INTO OLD GREYTOWN ROAD INTO N3 DROP OFF<br>IND LOAD PASSENGERS, RETURN ALONG THE FORWARD ROUTE   |

|      |  | <b>transport</b> Department: Transport Province of KwaZulu-Natal  |  | GAZETTE<br>LGKZNG48-2023-MAR<br>REGION: ALL  |
|------|--|---|--|--|
| 1)   | Application Nun  | nber: APP0151432  | 2)                                       | Gazette Number: LGKZNG48-2023-MAR  |
| 3)   | Applicant: AB M<br>ID NO. 66091856<br>Association: CI                          |   | 4)                                       | Applicant Address:<br>342 CRONS ROAD<br>ORIBI VILLAGE<br>PIETERMARITZBURG<br>3201  |
| 5)   | Existing Licence<br>ID NO. NOT APP   | Holder: NOT APPLICABLE  | 6)                                       | Existing Licence Holder Address:<br>NOT APPLICABLE   |
| 7)   | Type of applicat   | ion: NEW OPERATING LICENCE  | 8)                                       | Operating Licence Number: LGKZN0403001091  |
| 9)   | Vehicle Type: M  | INIBUS TAXI   | 10)                                      | 1 X 9-16 (SEATED) + 0 (STANDING)   |
| 11)  | Region: UMGUN  | IGUNDLOVU   |  |  |
| 12.1 | CLARENDON INE<br>FROM VILLERS I<br>PIETERMARITZ,<br>OUTBOUND.<br>FROM CITY TER | BOSHOFF, CHURCH, OLD MARKET. TO CITY TEF  | MINÁL-BUS/TAXI SE<br>ERCIAL, LONGMARI    | TCHENER, TAUNTON, ROBERTS, CHAPLR, BERG, RETIEF,<br>ERVICE.<br>KET, OLD MARKET, CHURCH, OTTO, PIETERMARITZ, CHAPLE,  |
| 12.2 | INBOUND :FROM<br>VICTORIA, RETIR   | EF, PIETERMARITZ, BOSHOFF, CHURCH, OLD MA<br>OM CITY TERMINAL-BUS/TAXI SERVICE (KPC0003                                       | RKET. TO (DESTINA<br>3) VIA: COMMERCIAI  | IK, DUINCAN, MCKENZIE, MONTGOMERY, HENDERSON, HOWICK,<br>ATION): CITY TERMINAL-BUS/TAXI SERVICE (KPC0003).<br>L, LONGMARKET, OLD MARKET, CHURCH, OTTO, PIETERMARITZ,<br>V): HOWICK ROAD, ATHLONE SCHOOL (KPR0153). |
| 12.3 | 22069N22068T00<br>INBOUND: FROM<br>COMMERCIAL, L                               | 053433 - BISLEY TO PIETERMARITZBURG<br>1 ORIBI ROAD TERMINUS-OPPOSITE ORIBI VALLE<br>ONGMARKET, RETIEF, PIETERMARITZ, BISHOFF | EY (KPR0109) VIA: O<br>, CHURCH, OLD MAR | RIBI, LONG, BUCKLEY, BOWKER, ORIBI, KING EDWARD, DURBAN,   |

| 2    |  | <b>transport</b> Department: Transport Province of KwaZulu-Natal  |  | GAZETTE<br>LGKZNG48-2023-MAR<br>REGION: ALL  |
|------|--|---|--|--|
| 1)   | Application Nur  | nber: APP0151435  | 2)   | Gazette Number: LGKZNG48-2023-MAR  |
| 3)   | Applicant: C KF<br>ID NO. 7507295<br>Association: NE   |   | 4)   | Applicant Address:<br>20 GARFISH CRESCENT<br>NEWLANDS EAST<br>DURBAN<br>4037   |
| 5)   | Existing Licenc<br>ID NO. NOT APP  | e Holder: NOT APPLICABLE<br><sup>2</sup> LICABLE  | 6)   | Existing Licence Holder Address:<br>NOT APPLICABLE   |
| 7)   | Type of applica  | tion: NEW OPERATING LICENCE   | 8)   | Operating Licence Number: LGKZN1403001718  |
| 9)   | Vehicle Type: N  | IINIBUS TAXI  | 10)  | 1 X 9-16 (SEATED) + 0 (STANDING)   |
| 11)  | Region: GREAT  | ER NORTH  |  |  |
| 12.1 | FROM STARTIN<br>LEFT INTO INAN<br>RIVERSIDE ROA  | IDA ROAD, INTO INANDA HIGHWAY, INTO INANDA ROAD,<br>AD, RIGHT ONTO THE M4, LEFT INTO LA LUCIA MALL OFF<br>G POINT IN NEWLANDS EAST, ALONG ROADS IN NEWLA  | , INTO SEA C<br>-RAMP, RIGI<br>NDS EAST A  | S PER FILE NO. "18/1/10/2/3, EXITING NEWLANDS EAST DRIVE,<br>OW LAKE ROAD, RIGHT INTO NORTH COAST ROAD, LEFT INTO<br>HT INTO ARMSTRONG AVENUE, INTO LA LUCIA MALL AND RETURN.<br>S PER FILE NO. "18/1/10/2/3. FROM JOHN DORY DRIVE, RIGHT INTO<br>ONTO MOUNT EDGECOMBE OFF-RAMP, RIGHT ONTO M41,LEFT |
|      |  | A ROCKS DRIVE BUSINESS AREA AND RETURN  | JRIH, LEFI (   | JNTO MOUNT EDGECOMBE OFF-RAMP, RIGHT ONTO M41,LEFT   |
| 12.2 | FROM STARTIN   | 0051843 - NEWLANDS EAST TO WESTMEAD<br>G POINT IN NEWLANDS EAST, ALONG ROADS IN NEWLA<br>OAD, INTO INANDA HIGHWAY, RIGHT INTO N2, THEN RIG<br>D MAIN ROAD (PINETOWN), INTO RICHMOND ROAD, RIGI  | GHT INTO UM  | S PER FILE NO. 18/1/10/23, EXITING NEWLANDS EAST DRIVE, LEFT<br>GENI ROAD (M19), PROCEEDING TOWARDS ST JOHNS AVENUE,<br>STMEAD INDUSTRIAL AREA - AND RETURN.   |
| 12.3 | FROM STARTIN   |   | NDS EAST A   | S PER FILE NO. 18/1/110/2/3, EXITING NEWLANDS EAST DRIVE,<br>OW LAKE ROAD, RIGHT INTO NORTH COAST ROAD, LEFT INTO  |
| 12.4 | FROM STARTIN<br>INTO INANDA R<br>(R102), LEFT IN   | OAD, INTO INANDA HIGHWAY, INTO INANDA ROAD, INTO<br>TO GOBLE ROAD, RIGHT INTO NMR AVENUE, INTO WALN   | SEA COW L  | S PER FILE NO. 18/1/10//2/3. EXITING NEWLANDS EAST DRIVE, LEFT<br>AKE ROAD, RIGHT INTO NORTH COAST ROAD, INTO UMGENI ROAD<br>ITO UNION STREET, LEFT INTO WEST STREET, RIGHT INTO POINT<br>SCOMBE TERRACE, TO ADDINGTON HOSPITAL AND RETURN.  |
| 12.5 | 2206LM2206TP0  | 0051847 - NEWLANDS EAST TO DURBAN.  |  |  |
|      | SOLDIERS WAY<br>ALTERNATIVEL'<br>FROM STARTIN<br>UMGENI ROAD<br>SOLDIERS WAY<br>ALICE STREET<br>PICKING UP ON  | , DURBAN, AND RETURN.<br>Y:<br>G POINT IN JOHN DORY DRIVE, NEWLANDS EAST, LEFT<br>(M19), LEFT INTO GOBLE ROAD, RIGHT INTO NMR AVENU,<br>RIGHT INTO PINE STREET, RIGHT INTO RUSSEL STREE<br>AND INTO RAND 53C - PASSENGERS TO BE DROPPED O<br>LY AT THE ORIGINS IN ALL THE ABOVE ROUTES.   | INTO INANDA<br>UE , INTO WA  | IS IN NEWLANDS EAST AS PER FILE NO. 18/1/10/2/3 TO RANK 53C,<br>A ROAD, INTO INANDA HIGHWAY, RIGHT INTO N2, LEFT INTO<br>ALNUT ROAD, RIGHT INTO ORDINANCE ROAD, LEFT INTO<br>D LEOPOLD STREET, RIGHT INTO WARWICK AVENUE RIGHT INTO<br>E AT THE MUNICIPALITY'S APPROVED DROP OFF POINTS, AND         |
|      | SEA COW LAKE<br>STREET, LEFT I<br>EN-ROUTE AT M<br>ALTERNATIVEL  | G POINT IN JOHN DORY DRIVE, NEWLANDS EAST, EXITII<br>ROAD, RIGHT INTO NORTH COAST ROAD, INTO UMGEN<br>NTO LEOPOLD STREET, RIGHT INTO WARWICK AVENUE<br>JUNICIPALITY APPROVED DROP-OFF AND PICK-UP POIN<br>Y:  | I ROAD, INTO<br>, RIGHT INTO<br>ITS.   | DS EAST, LEFT INTO INANDA ROAD, INTO INANDA HIGHWAY, INTO<br>D SOLDIERS WAY, RIGHT INTO PINE STREET, RIGHT INTO RUSSELL<br>D ALICE STREET AND RANK 53C DROPPING OFF AND PICKING UP   |
|      | FROM STARTIN<br>RIGHT INTO N2,<br>ONTO N3, ALON<br>LEFT INTO LEOI<br>ROUTE AT MUN<br>DURBAN, ALON<br>PASSENGERS E<br>UNTIL REACHIN<br>6.FROM STARTI<br>INTO INANDA R<br>SOLDIERS WAY | G POINT IN JOHN DORY DRIVE, NEWLANDS EAST, EXITI<br>LEFT INTO UMGENI ROAD (M19), RIGHT INTO ALPINE RO<br>G OLD DUTCH ROAD, INTO ALICE STREET, RIGHT INTO<br>POLD STREET, RIGHT INTO WARWICK AVENUE, RIGHT IN<br>CIPALITY APPROVED DROP-OFF AND PICK-UP POINTS.<br>G ALPINE/BRICKFIELD ROADS, COMMENCING AT THE IN<br>SE PICKED UP. ON THE RETURN JOURNEY TO NEWLAND<br>G THE INTERSECTION OF ALPINE ROAD AND STANLEY (<br>NG POINT AT JOHN DORY DRIVE IN NEWLANDS EAST, A<br>OAD, INTO INANDA HIGHWAY, RIGHT INTO NS. LEFT INT<br>, AND INTO RANK 53C, PASSENGERS TO BE DROPPED C | DAD, PROCE<br>SOLDIERS W<br>NTO ALICE S<br>SUBJECT TO<br>ITERSECTIO<br>DS EAST, NO<br>COPLEY DRI<br>LONG ROAD<br>D N3, TRAVE | PASSENGERS BE SET DOWN, ALONG BRICKFIELD/ALPINE ROADS,   |
| 12.6 | RETURN FROM<br>ROAD (R102): IN   | ITO NORTH COAST ROAD, LEFT INTO SEA COW LAKE RO   | DAD, ONTO II   | NTO NMR AVENUE, LEFT INTO GOBLE ROAD, RIGHT INTO UMGENI<br>NANDA HIGHWAY, INTO INANDA ROAD, RIGHT INTO NEWLANDS<br>A HIGHWAY, ONTO INANDA ROAD, RIGHT INTO NEWLANDS EAST.  |



transport Department: Transport

Province of KwaZulu-Natal

## GAZETTE

LGKZNG48-2023-MAR

REGION: ALL

12.7 21004R21004R00051832 - CONDITIONS/RESTRICTIONS

PASSENGERS MAY BE PICKED UP AND / OR SET DOWN ONLY DESIGNATED TAXI RANKS OR TAXI STOPS, WHICH SHALL EXCLUDE BUS STOPS.

ENTRY OR RANKING ON PRIVATE PROPERTY IS NOT PERMITTED WITHOUT THE WRITTEN PERMISSION OF THE LANDLORD, A COPY OF WHICH MUST BE SUPPLIED TO THE BOARD BEFORE UPLIFTING THE OPERATING LICENCE.

ON THE FORWARD JOURNEY FROM NEWLANDS EAST TO THE CITY OF DURBAN, THEY CAN ONLY DROP-OFF PASSENGERS ALONG ALPINE AND BRICKFIELD ROADS AND NOT PICK UP PASSENGERS. ON THEIR RETURN JOURNEY THEY CAN PICKUP PASSENGERS GOING TO NEWLANDS EAST ALONG BRICKFIELD AND ALPINE ROADS. NO TAXIS ON THE FORWARD ROUTE ARE ALLOWED TO PICK UP PASSENGERS TO NEWLANDS EASTS ON THE WAY TO DURBAN. THEY CAN ONLY PICK UP PASSENGERS ON THE RETURN JOURNEY TO NEWLANDS EAST.

WITHOUT HAVING ENTERED INTO AN AGREEMENT WITH THE OTHER OPERATORS ON A COMMON ROUTE, AS CONTEMPLATED BY SECTION 88 (2) (B) OF ACT 22 OF 2000, PICKING UP OR SETTING DOWN OF PASSENGERS ON SUCH ROUTE IS NOT PERMITTED. A COPY OF SUCH AGREEMENT MUST BE SUPPLIED TO THE BOARD.

AT RANKS, WHETHER ON-STREET OR OFF-STREET, ONLY THE TAXIS THAT CAN BE ACCOMMODATED IN THE DEMARCATED AREA MAY OCCUPY THE RANK, EXCESS VEHICLES MUST HOLD ELSEWHERE AT DESIGNATED HOLDING ARREARS.

RANK PERMITS OR LETTERS OF AUTHORITY MUST BE PRODUCED WHEN UPLIFTING, IN RESPECT OF ALL RANKS IN MUNICIPAL ARREARS, IN PARTICULAR IN RESPECT OF INTER-PROVINCIAL DESTINATIONS.

THE VEHICLE MUST BE COVERED BY MOTOR VEHICLE INSURANCE AS WELL AS PERSONAL LIABILITY INSURANCE.

THE ALLOCATION OF ANY ROUTE OR PORTION OF HE ROUTE IS SUBJECT TO THE CONDITION THAT HAS BEEN APPROVED AND ALLOCATED IN GOOD FAITH AND SUCH ROUTE WILL BE INVALID SHOULD IT TRANSPIRE THAT THE ROUTE OR PORTION THEREOF WILL, OR HAS CAUSED CONFLICT DUE TO IT HAVING BEEN APPROVED BASED ON INCORRECT OR FALSE INFORMATION SUPPLIED TO THE BOARD, OR AS A RESULT OF AN ERROR. IN SUCH INSTANCE THE OPERATING LICENCE MUST BE RETURNED TO THE BOARD FOR CORRECTION.

|      | <b>transport</b> Department:         Transport         Province of KwaZulu-Natal  |                                 | GAZETTE<br>LGKZNG48-2023-MAR<br>REGION: ALL   |
|------|---|---------------------------------|---|
| 1)   | Application Number: APP0151441  | 2)                              | Gazette Number: LGKZNG48-2023-MAR   |
| 3)   | Applicant: EM KHUSI<br>ID NO. 6806135334088<br>Association: NYANDEZULU TAXI ASSOCIATION   | 4)                              | Applicant Address:<br>P.O BOX 42803<br>PORT SHEPSTONE<br>4240   |
| 5)   | Existing Licence Holder: NOT APPLICABLE<br>ID NO. NOT APPLICABLE  | 6)                              | Existing Licence Holder Address:<br>NOT APPLICABLE  |
| 7)   | Type of application: NEW OPERATING LICENCE  | 8)                              | Operating Licence Number: NOTAVAILABLE  |
| 9)   | Vehicle Type: MINIBUS   | 10)                             | 1 X 15 (SEATED) + 0 (STANDING)  |
| 11)  | Region: UGU-OGWINI  |                                 |   |
| 12.1 | 22067A22067A00054999 - NYANDEZULU TO PORT SHEPSTONE<br>NYANDEZULU TAXI RANK, MBUTHWENI, SHABENI, THINGWANA RIVE<br>NDUMENI FARM TURN OFF DIP TANK, WESELI, BHULUNGA, THAFEN<br>PROCEED TO PORT SHEPSTONE USING PARAGRAPH 01 DIRECT AN<br>KWAMAMTOLO STORE ROAD A2408, SHIBE TO MASELE, MBELE MKH<br>RANK.   | I KWAHLONGW                     | A, BHEQU, BRIDGE, INSINGIZI SCHOOL D1055 BACK TO P55<br>NDEZULU P55 PROCEED TO PORT SHEPSTONE TURN RIGHT TO |
| 12.2 | 22067A22067A00055002 - ESIGQONGWENI TO PORT SHEPSTONE   |                                 |   |
|      | ESIGQOKWENI CRÈCHE, MACHI, TURN RIGHT INTO P55 INYANDEZU<br>STORE, MDLUNGWANA, SANGWENI, RANK, BETINIA, SPORT GROUN<br>APOSTOLIDEN, MEMEZI, NORWEGIAN CHURCH, KZT JOIN N2 MARBU<br>RANK DIRECT AND RETURN.  | ID, KLUSNER FA                  | RM SETTLEMENT STORE, TURN LEFT IZOTSHA ROBOTS, ZEST,  |
| 12.3 | 22067A2206EZ00055003 - ESIGQONGWENI TO MARGATE  |                                 |   |
|      | FROM ESIGQOKWENI CRÈCHE MACHU TURN RIGHT INTO P55 INYANDEZULU KWANTAKA, BOMELA CHURCH, FAITH MISSION, KWATATA, NQOKO<br>BOTTLE STORE, MDLUNGWANA, SANGWENI RANK, BETINA SPORT GROUND, KLUSNER FARM SETTLEMENT STORE, GO THROUGH IZOTSHA ROBOTS,<br>KWAFOSI, SOUTH COAST MALL, JOIN R620. SHELLY BEACH BUS STOP, UNION MOTORS, ST MITCHEL, UVONGO BUS STOP, DOUGLAS MITCHEL, BIRD<br>PARK DROP OFF, FEDERATED TIMBERS, MANABA, LUCKY LOMATI, MIDAS, TURN LEFT AT ROBOT INTO MARINE DRIVE, MARGATE HOTEL, MARGATE<br>SANDS, TURN RIGHT INTO UPLAND ROAD AND TURN RIGHT INTO ERASMUS ROAD, SAPS, AND TURN LEFT INTO R620 TO MARGATE TAXI RANK<br>DIRECT AND RETURN USING THE SAME ROUTE. |                                 |   |
| 12.4 | 2206EZ2206EZ00055001 - SANGWENI TO MARGATE  |                                 |   |
|      | FROM SANGWENI TAXI RANK TURN LEFT TO ROAD D1014, MZOTHO<br>BOUNDARY TURN AROUND TO P55 TOWARDS, MARGATE DIRECT A  |                                 | GUMBI, MTOLO PICK UP, NKOSI NDWALANE, IZOTSHA RIVER   |
| 12.5 | 2206F42206EZ00055000 - NYANDEZULU TO MARGATE  |                                 |   |
|      | FROM OHLANGENI (BOUNDARIES), EZIMANGWENI, MAVUNDLA SCH<br>TAXI RANK, BETHANI SPORT GROUND, BUYANI, CROSS ROBOTS P5<br>UNION MOTORS, ST MIKES DROP OFF R620, UVONGO BUS STOP, DI<br>LOMAN, MIDAS, INTO MARINE DRIVE, ROAD, INTO R620, TO MARGAT  | 5, FOSI, SHELLY<br>OUGLAS MITCH | BEACH BUS STOP, TURN RIGHT AND JOIN R620. PICK & PAY,   |
| 12.6 | 2206LS22067A10054998 - GUGULETHU TO PORT SHEPSTONE  |                                 |   |
|      | 1. GUGULETHU D916, OKHALWENI, MADLALA, RAILWAY TRACKING,<br>CHURCH, FAITH CHURCH, KWATATA, NOOKO BOTTLE STORE, MDLI<br>SETTLEMENT STORE, TURN LEFT IZOTSHA ROBOTS, ZEST, APOSTC<br>MANDELA DRIVE GATES, PORT NATAL, TAJ HOTEL, TURN LEFT ROB  | JNGWANA, SAN<br>DDEN, MEMEZI,   | GWENI RANK, BETENIA, SPORT GROUND, FLUSNER FARM<br>NORWEGIAN CHURCH, KZT, JOIN N2 MARBURG AND TURN RIGHT    |
|      | (THESE ARE PICKING AND DROPPINGS).  |                                 |   |
|      | ALTERNATIVE 1.  |                                 |   |
|      | GUGULETHU D916 OKHALWENI, MADLALA, RAILWAY TRACKING, TUI<br>MADLALA, MANSFIELD FARM, LAYNETTE ROAD, D178 MCHUNU STO<br>WITH PICKUPS AND DROPS ON PARAGRAPH 01 TURN LEFT AT ROB  | RE, MBUMBAZI,                   | TURN OFF NORTON FARM, NYANDEZULU TAXI RANK, PROCEED   |
|      | ALTERNATIVE 2.  |                                 |   |
|      | GUGULETHU D916 OKHALWENI SPORT GROUNDS, COMMUNITY HAI<br>MZINDLE, KWA MAFU, NO. 1 THINGWANA BRIDGE, MADWALENI, KW,<br>PARAGRAPH 02.   |                                 |   |
|      | ALTERNATIVE 3.  |                                 |   |
|      | GUGULETHU D916 OKHALWENI, MADLALA, NSANGWINI, MADLALA T<br>OF GOD, SANGWENI, BUYANI, CROSS IZOTSHA ROBOTS P55, FOSI,<br>OSLO BEACH 01, OLSO BEACH 02, DAWN VIEW, SHIP WRECK, HOSP<br>SHEPSTONE STREET, QUARRY ROAD CROSS ROBOT AT NELSON M<br>AND RETURN.   | TURN LEFT MYO<br>ITAL, CORNER   | DLA, DRIVE INN, MC DONALD FARM, NASH GARAGE, BOBOYI RIVER, STREET, MCARTHUR STREET REYNOLD STREET, DENNIS   |

|      |   | <b>transport</b> Department: Transport Province of KwaZulu-Natal   |     | <b>GAZETTE</b><br>LGKZNG48-2023-MAR<br>REGION: ALL                                |  |  |
|------|---|--|-----|---|--|--|
| 1)   | Application Nun   | nber: APP0151446   | 2)  | Gazette Number: LGKZNG48-2023-MAR   |  |  |
| 3)   | Applicant: AB M<br>ID NO. 66091856<br>Association: CI   |  | 4)  | Applicant Address:<br>342 CRONS ROAD<br>ORIBI VILLAGE<br>PIETERMARITZBURG<br>3201 |  |  |
| 5)   | Existing Licence<br>ID NO. NOT APP  | Holder: NOT APPLICABLE   | 6)  | Existing Licence Holder Address:<br>NOT APPLICABLE                                |  |  |
| 7)   | Type of applicat  | ion: NEW OPERATING LICENCE   | 8)  | Operating Licence Number: LGKZN0403000025   |  |  |
| 9)   | Vehicle Type: M   | INIBUS TAXI  | 10) | 1 X 9-16 (SEATED) + 0 (STANDING)  |  |  |
| 11)  | Region: UMGUN   | IGUNDLOVU  |     |   |  |  |
| 12.1 | CLARENDON INE<br>FROM VILLERS I<br>PIETERMARITZ,<br>OUTBOUND.<br>FROM CITY TER  | 22068P22068P00053431 - CLARENDON TO PIETERMARITZBURG<br>CLARENDON INBOUND (FORWARD).<br>FROM VILLERS DRIVE-WYKEHAM COLLEGIATE SCHOOL VIA VILLERS, ROBERTS, KITCHENER, TAUNTON, ROBERTS, CHAPLR, BERG, RETIEF,<br>PIETERMARITZ, BOSHOFF, CHURCH, OLD MARKET. TO CITY TERMINAL-BUS/TAXI SERVICE.<br>OUTBOUND.<br>FROM CITY TERMINAL-BUS/TAXI SERVICE (KPC0003) VIA: COMMERCIAL, LONGMARKET, OLD MARKET, CHURCH, OTTO, PIETERMARITZ, CHAPLE,<br>ROBERTS, VILLERS TO VILLERS DRIVE-WYKEHAM COLLEGIATE SCHOOL |     |   |  |  |
| 12.2 | 22068Q22068Q00053432 - WEMBLEY TO PIETERMARITZBURG<br>INBOUND :FROM HOWICK ROAD-ATHLONE SCHOOL (KPR0153) VIA: OL HOWICK, LINK, DUINCAN, MCKENZIE, MONTGOMERY, HENDERSON, HOWICK,<br>VICTORIA, RETIEF, PIETERMARITZ, BOSHOFF, CHURCH, OLD MARKET. TO (DESTINATION): CITY TERMINAL-BUS/TAXI SERVICE (KPC0003).<br>OTUBOUND: FROM CITY TERMINAL-BUS/TAXI SERVICE (KPC0003) VIA: COMMERCIAL, LONGMARKET, OLD MARKET, CHURCH, OTTO, PIETERMARITZ,<br>COMMERCIAL, HOWICK, WEMBLEY TERRACE, TAUNTON, HOWICK TO (DESTINATION): HOWICK ROAD, ATHLONE SCHOOL (KPR0153). |  |     |   |  |  |
| 12.3 | 22069N22068T00053433 - BISLEY TO PIETERMARITZBURG<br>INBOUND: FROM ORIBI ROAD TERMINUS-OPPOSITE ORIBI VALLEY (KPR0109) VIA: ORIBI, LONG, BUCKLEY, BOWKER, ORIBI, KING EDWARD, DURBAN,<br>COMMERCIAL, LONGMARKET, RETIEF, PIETERMARITZ, BISHOFF, CHURCH, OLD MARKET.<br>OUTBOUND: FROM CITY TERMINAL-BUS/TAXI SERVICE (KPC0003)VIA: COMMERCIAL, DURBAN, KING EDWARD, ORIBITO TO ORIBI ROAD TERMINUS-<br>OPPOSITE ORIBI VILLAGE (KPR0109).  |  |     |   |  |  |

|      |  | transport   |  | GAZETTE   |  |
|------|--|---|--|---|--|
| 9    |  | Department:   |  | LGKZNG48-2023-MAR   |  |
| 4    | Allowing Sur   | Transport<br><b>Province of KwaZulu-Natal</b>   |  | REGION: ALL   |  |
| 1)   | Application Nur                                      | nber: APP0151447  | 2)   | Gazette Number: LGKZNG48-2023-MAR   |  |
| 3)   | Applicant: SGB<br>ID NO. 65082509<br>Association: KV |   | 4)   | Applicant Address:<br>20 READING AVENUE<br>NEW GERMANY<br>3610  |  |
| 5)   | Existing Licence<br>ID NO. NOT APP                   | e Holder: NOT APPLICABLE<br>PLICABLE  | 6)   | Existing Licence Holder Address:<br>NOT APPLICABLE  |  |
| 7)   | Type of applicat                                     | ion: NEW OPERATING LICENCE  | 8)   | Operating Licence Number: LGKZN1203000925   |  |
| 9)   | Vehicle Type: M                                      |   | 10)  | 1 X 15 (SEATED) + 0 (STANDING)  |  |
| 11)  | Region: NINGIZ                                       |   |  |   |  |
| 12.1 | 2206QB21004R0  | 0049767 - UMLAZI SECTION Z TO DURBAN METRO  |  |   |  |
|      | RIGHT INTO 107<br>LEFT INTO MR6                      | 159, RIGHT INTO SOUTH SPINAL ROAD, TURN INTO  | ) (MR60), UMBUME<br>INTO ROAD 2108,                      | AD 2474 AND RETURN ALONG ROAD 2456, RIGHT INTO ROAD 2403,<br>3ULU ROAD TO Y SECTION PHILANI AREA AND RETURN, TURN<br>RIGHT INTO MAYIBUYE DRIVE, TURN LEFT INTO GUM TREE   |  |
| 12.2 | 2206QB21004R0  | 0049768 - UMLAZI SECTION Z TO DURBAN METRO  |  |   |  |
|      |  | LEFT JOIN UMDLEBE ROAD, RIGHT INTO ROAD 16  |  | INTO ROAD 1603, TURN RIGHT INTO UMDLEBE ROAD, RIGHT INTO<br>3, 1702, UNIT 17, TURN RIGHT, JOIN MANGOSUTHU HIGHWAY AND   |  |
| 12.3 | FROM Z RANK,<br>TURN RIGHT IN                        | 2206QB21004R00049765 - UMLAZI SECTION Z TO DURBAN METRO<br>FROM Z RANK, JOIN SPINAL ROAD, TURN RIGHT INTO SIMELNANE ROAD, TURN RIGHT INTO DINIZULU GROVE, TURN RIGHT INTO BHUBESI PLACE AA,<br>TURN RIGHT INTO NGWENYA GROVE, TURN RIGHT INTO BOYI SIMELANE AVENUE, LEFT INTO MUGABE ROAD, LEFT INTO SOUTH SPINAL ROAD AND<br>PROCEED AS PER ROUTE 5. |  |   |  |
| 12.4 | 2206QB21004R0  | 0049766 - UMLAZI SECTION Z TO DURBAN METRO  |  |   |  |
|      | SECTION, SOUT  | H SPINAL ROAD, TURN INTO BHAMBATHA STREET<br>E LN, TURN RIGHT INTO MAFUKUZELA STREET, TU  | , TURN INTO SHAI<br>RN LEFT INTO MS                      | AA AND RETURN RIGHT INTO SOUTH SPINAL ROAD TO CC<br>(A CIRCLE (BB). TURN RIGHT INTO BHAMBATHA STREET, TURN<br>QHOBOZA CRESCENT, TURN LEFT INTO MNYANDU ROAD, TURN<br>LEFT INTO SOUTH SPINAL ROAD AND PROCEED AND PROCEED AS                       |  |
| 12.5 | 2206QB21004R0  | 0049769 - UMLAZI SECTION Z TO DURBAN METRO  |  |   |  |
|      | ROAD, TURN RI<br>TURN LEFT INT<br>JOIN M4 FREEW      | GHT INTO ROAD 2403, INTO MAYIBUYE STREET, TU<br>D ROAD 421 AND JOIN MANGOSUTHU HIGHWAY, V   | JRN LEFT INTO PH<br>ROBOT, PASS EZI<br>DAD, TURN LEFT IN | NZANGAKHONA CLOSE AND RETURN RIGHT INTO SOUTH SPINAL<br>IAMBILI ROAD, P SECTION, TURN RIGHT INTO MAYIBUYE DRIVE,<br>MBUZINI, PASS MSHIYENI HOSPITAL, PASS REUNION, JOIN M30,<br>ITO FIELD STREET, TURN LEFT INTO PINE STREET, ALONG<br>N REVERSE. |  |
|      | ROAD, RIGHT IN<br>INTO SARNIA RO                     | TOMANGOSUTHU HIGHWAY TO SOUTH COAST RC  | DAD PASS WEMA,   | HT INTO ROAD 1603, INTOEPHRAIM MDALA INTO MAPHUMULO<br>MOBENI, CLAIRWOOD, LEFT INTO EDWIN SWALES VCORIVE RIGHT<br>WICK AVENUE, RIGHT INTO ALICE STREET, RIGHT INTO MARKET   |  |
|      | 5.3. FROM MANO<br>SOUTH COAST                        | GOSUTHU HIGHWAY, RIGHT INTO ROAD NO.12 ANI<br>ROAD, RIGHT INTO SOUTH COAST ROAD, PROCEE   | D PROCEED TURN<br>D TO JOIN M4 INK                       | ING LEFT INTO EZIMBUZINI TAXI RANK OR PROCEED JOINING OLD<br>OSI ALBERTLUTHULI FREEWAY AND PROCEED TO RANK 101/50.  |  |
|      | HIGHWAY INTO   | SOSUTHU HIGHWAY TURN LEFT INTO OFF RAMP "<br>SOUTH COAST ROAD AND PROCEED TO THE M4 (I<br>IUE, RIGHT INTO ALICE STREET, RIGHT INTO MARI   | INKOSI ALBERT LU   | PITAL AND TURNING LEFT INTO AN ONRAMP TO MANGOSUTHU<br>JTHULI FREEWAY). LEFT INTO MOORE ROAD OFF RAMP INTO<br>ROCEED TO RANK 101/50 ON MARKET ROAD.   |  |
|      | ALTERNATIVE  |   |  |   |  |
|      | ROAD, INTO LEO                                       |   | NTO ALICE STREE  | ACE, RIGHT INTO STANGER STREET, LEFT INTO ORDNANCE<br>T, RIGHT INTO MARKET ROAD AND PROCEED TO RANK 101/50 ON<br>SE.  |  |
|      | 5.6. FROM M4 LE<br>QUEEN STREET<br>IN REVERSE.       | EFT INTO MOORE ROAD OFF RAMP INTO WARWICH<br>AND PROCEED TO RANK ON QUEEN OUTSIDE TH  | K "AVENUE, RIGHT<br>E CATHEDRAL, RA                      | INTO ALICE STREET, RIGHT INTO GREYSTREET, RIGHT INTO<br>INK 101 AND RETURN SUBSTANTIALLY ALONG THE SAME ROUTE   |  |

| 2               |   | <b>transport</b> Department:  |   |   | GAZETTE<br>LGKZNG48-2023-MAR   |
|-----------------|---|---|---|---|--|
| 4               | ALL   | Transport<br><b>Province of KwaZulu-Natal</b>   |   |   | REGION: ALL  |
| 1)              | Application Nun   | nber: APP0151458  | 2)  | Gazette Number  | : LGKZNG48-2023-MAR  |
| 3)              | Applicant: T TSI<br>ID NO. 71020654<br>Association: PC  |   | 4)  | Applicant Addre<br>P.O BOX 2011<br>POMEROY<br>3020  | ss:  |
| 5)              | Existing Licence<br>ID NO. NOT APP  | Holder: NOT APPLICABLE<br>PLICABLE  | 6)  | Existing Licence  | e Holder Address:<br>E   |
| 7)<br>9)<br>11) | Type of applicat<br>Vehicle Type: M<br>Region: UMZINY   |   | 8)<br>10)   |   | <b>ce Number:</b> NOTAVAILABLE<br>) + 0 (STANDING)   |
| ,<br>12.1       | ALTERNATIVE 1<br>TO WILSON STR<br>LANDMAN STRE<br>HATTINGSPRUIT<br>FROM NEWCAS'<br>R103 TO VILLER<br>M2, FROM M2 OI<br>ANDERSON STR<br>COMMISSIONER<br>STREET TURN L  | EET, DUNDEE, FROM WILSON ST TURN<br>ET (R68), FROM KARL LANDMAN STREE<br>FOLLOW R621 TO DANNHAUSER, FROI<br>TLE TURN LEFT ONTO R34 (MEMEL), FO<br>S, FROM VILLERS TURN RIGHT ONTO N<br>FF- RAMP ONTO SIEMERT ROAD (M31), F<br>EET, FROM ANDERSON STREET TO NISSIK STR                       | DNE STREET) TURN RIGHT<br>LEFT INTO VICTORIA STRE<br>TFOLLOW R88, FROM R88<br>M DANNHAUSER FOLLOW P<br>LOW R34 TO MEMEL, FOLL<br>W R34 TO MEMEL, FOLL<br>3, FOLLOW N3 TO HEIDELE<br>ROM SIMERT ROAD (M31)<br>GGET STREET, FROM NUG<br>SET (M9), FROM RISSIK STI | INTO R33 POMEROY<br>ET (R68), FROM VICTO<br>TURN RIGHT INTO R6<br>K021 TO N11 TURN R10,<br>JURG, FOLLOW N3 TO<br>FOLLOW INTO END S<br>GET STREET TURN LE<br>REET (M9) TURN RIGH | FOLLOW R33 TO HELPMEKAAR, FOLLOW R33   |
|                 | ALTERNATIVE 2<br>TO WILSON STR<br>LANDMAN STRE<br>HATTINGSPRUIT<br>BYPASS, FROM<br>STREET, FROM.<br>TO STANDERTO<br>STREET, FROM.<br>HEILDELBURG, J   | FROM POMEROY TAXI RANK (SHEPST)<br>EET, DUNDEE, FROM WILSON STREET<br>FT (R68), FROM KARL LANDMAN STREE<br>FOLLOW R621 TO DANNHAUSER, FROI<br>NEWCASTLE BYPASS FOLLOW N11 TO \<br>JOUBERT STREET TURN RIGHT INTO DA<br>N (BOTHA STREET), FROM BOTHA STR<br>KROG STREET EXIT STANDERTON ON R | TURN LEFT INTO VICTORIA<br>T FOLLOW R68, FROM R68<br>M DANNHAUSER FOLLOW F<br>/OLKSRUS (LAINGSNEK ST<br>N PIENAAR STREET (R543)<br>EET TURN LEFT INTO LOME<br>(23 FOLLOW R23 PAS GREF<br>J JOHANNESBURG, FOLLOV   | STREET (R68), FROM<br>TURN RIGHT INTO R6<br>K621 TO N11, TURN RI<br>REET), FROM LAINGS<br>), FROM DAN PIENAAF<br>AARD STREET, FROM<br>/ LINGSTAD, FOLLOW<br>/V N3 TO JOHANNESBI | NEK STREET TURN LEFT INTO JOUBERT<br>R STREET TURN RIGHT ONTO R23 FOLLOW R23<br>M LOMBAARD STREET TURN LEFT INTO KROG                          |
| 12.2            |   | 0053078 - POMEROY TO TUGELA FERRY   |   |   |  |
| 12.3            |   | Y TAXI (SHEPSTONE STREET) TURN LEF<br>0053084 - POMEROY TO DUNDEE   | T ONTO R33 FOLLOW R33   | TO TUGELA FERRY T   | AXI RANK OFF- LOAD & LOAD AND RETURN   |
|                 | FROM POMERO   | Y TAXI RANK (SHEPSTONE STREET) TUF<br>WILSON STREET (R68) TURN RIGHT INT  |   |   | AR, FOLLOW R33 TO WILSON STREET,<br>REET (R68) TURN LEFT INTO TAXI RANK OFF  |
| 12.4            | KZNNRCBC601NS115122 - FROM POMEROY TAXI RANK (SHEPSTONE STREET) TURN LEFT INTO R33, TURN RIGHT P363(EMZWENI) PASS EMSITHA OFF<br>LOAD AND LOAD, ENTANYEZULU OFF LOAD AND LOAD, STRAIGHT TO MACHIJANE ROAD OFF LOAD AND LOAD, MKHAMU OFF LOAD AND LOAD, TURN<br>RIGHT TO KWALIDINGI OFF LOAD AND LOAD AND RETURN USING THE SAME ROUTE. |   |   |   |  |
| 12.5            | PASS MOZANE (   |   | ZE OFF LOAD AND LOAD, F   | OLLOW HELPMEKAA   | /INI TURN LEFT TO P32 OFF LOAD AND LOAD,<br>R ROAD (P32) AND TURN LEFT P361 PASS<br>G THE SAME ROUTE.  |
| 12.6            | FROM POMERO   | IS115184 - POMEROY TO EMTHALENI<br>Y TAXI RANK TURN LEFT INTO R33, FOLI<br>S OFF LOAD AND LOAD, PASS EMTHALE  | LOW R33 AND TURN LEFT E<br>NI OFF LOAD AND LOAD AN  | 02287, PASS GORDIN<br>ID RETURN USING TH  | OFF LOAD AND LOAD, GO STRAIGHT WITH<br>IE SAME ROUTE.  |
| 12.7            | PICK AND DROP<br>KWAMNYOVU PI   | , FOLLOW P281 PASS KWASHANGASE F  | ICK AND DROP, FOLLOW P  | 281 PASS GUNJANE (  | T INTO P281, FOLLOW P281 PASS ESTHUBINI<br>DFF LOAD AND LOAD, FOLLOW P281 PASS<br>DAD UP TO EMANGWENI, ESDIBE PICK AND                         |
| 12.8            | FROM POMERO'<br>LOAD, FOLLOW  |   |   |   | SHT INTO P281 PASS ESTHUBINI OFFLOAD AND<br>AND LOAD, PASS EMZWENI PICK AND DROP   |
| 12.9            | PASS GWAMANI<br>D1273 FOLLOW  |   | È PICK AND DROP, PAŚS M<br>DROP, PASS ESKHALENI F   | QAWENI PICK AND DF<br>PICK AND DROP PASS  | LOW R33 TO ROAD FOUR PICK AND DROP,<br>ROP, PASS CHWAKA THEN TURN LEFT INTO<br>3 ESDAKENI PICK AND DROP, PASS<br>RN BACK USING THE SAME ROUTE. |
| 12.10           | GWAMANDA PIC  | K AND DROP, PASS MAKHANKANE PICK<br>PASS EMBONGOLWENI PICK AND DROP   | AND DROP, PASS MQAWE  | NI PICK AND DROP, P   | LLOW R33 UP TO ROAD FOUR PICK AND DROP<br>ASS CHWAKA THEN TURN LEFT INTO D1273<br>SXOBANYAWO PICK AND DROP AND RETURN                          |
| 12.11           |   |   |   |   |  |
| 12.12           | FROM POMERO<br>AND DROP, PAS  | S MAKHANKANE PICK AND DROP, PASS  | MQAWENI PICK AND DROP<br>OP FOLLOW D1273 THEN T   | P, PASS CHWAKA THE<br>URN RIGHT KWADUM  | PICK AND DROP, FOLLOW GWAMANDA PICK<br>IN TURN LEFT INTO D1273 FOLLOW D1273<br>IA PICK AND DROP PASS OSIZWENI PICK AND                         |



GAZETTE

LGKZNG48-2023-MAR

REGION: ALL

12.13 KZPRERC2802469 - POMEROY TO GREYTOWN FROM GREYTOWN TAXI RANK (SHEPSTONE STREET) TURN LEFT INTO R33 FOLLOW R33 PASS TUGELA FERRY PASS KOPI, PASS KEATES DRIFT, PASS NGOME AND DROP OFF, FOLLOW R33 THEN TURN RIGHT INTO R74, FOLLOW R74 AND TURN LEFT INTO BELL STREET AND TURN LEFT INTO SARGEANT STREET UP TO GREYTOWN TAXI RANK DROP OFF AND PICK UP AND RETURN USING THE SAME ROUTE.

|      | transport       Department:       Transport       Province of KwaZulu-Natal  |             | <b>GAZETTE</b><br>LGKZNG48-2023-MAR<br>REGION: ALL                              |  |
|------|--|-------------|---|--|
| 1)   | Application Number: APP0151464   | 2)          | Gazette Number: LGKZNG48-2023-MAR   |  |
| 3)   | Applicant:  MNCUBE (PTY) LTD ID NO. 2017/3832/07 Association: LAMONTVILLE TAXI OWNERS ASSOCIATION  | 4)          | Applicant Address:<br>32 TIVALI GARDENS<br>MOBENI HEIGHTS<br>4092               |  |
| 5)   | Existing Licence Holder: MA MNCUBE<br>ID NO. 8409126392088   | 6)          | Existing Licence Holder Address:<br>32 TIVOLI GARDENS<br>MOBENI HEIGHTS<br>4092 |  |
| 7)   | Type of application: NORMAL TRANSFER   | 8)          | Operating Licence Number: LGKZN1203001710                                       |  |
| 9)   | Vehicle Type: MINIBUS  | 10)         | 1 X 14 (SEATED) + 0 (STANDING)  |  |
| 11)  | Region: NINGIZMU 2   |             |   |  |
|      | <ol> <li>JOIN LUSHEZI ROAD, TURN LEFT HADEBE STREET MBHELE STREET. JOIN MHLONGO ROAD, TURN LEFTHULL ROAD, RIGHT KAULA ROAD, LEFT T<br/>KULU STREET, GWALA STREET, RIGHT INTO HULL ROAD, INTO PENDLEBURY ROAD, INTO HIMALAYAS ROAD, TURN LEFT INTO THE ON-RAMP TO<br/>INKOSI ALBERT LUTHULI FREEWAY (M4), LEFT INTO MOORE ROAD OFF-RAMP, ALONG MOORE ROAD, RIGHT INTO WARWICK AVENUE AND PROCE<br/>TURNING RIGHT INTO TOMATO HALL TAXI RANK IN WARWICK AVENUE.</li> <li>2 SAME AS ABOVE, WARWICK AVENUE, RIGHT INTO ALICE STREET, RIGHT INTO SOLDIERS WAY AND PROCEED TO SOLDIERS WAY TAXI RANK.<br/>ALTERNATIVE (1) (M4), RIGHT INTO WEST STREET, RIGHT INTO POINT ROAD, RIGHT INTO BAYTERRACE, RIGHT INTO SHEPSTONE STREET, LEFT<br/>INTO PINE STREET, RIGHT INTO FILD STREET AND PROCEED TO SOLDIERS WAY TAXI RANK. ALONG PINE STREET, RIGHT INTO RUSSELL STREE<br/>LEFT INTO LEOPOLD STREET, LEFT INTO MARKET ROAD, RIGHT INTO A SERVICE ROAD BEHIND ENGLISH MARKET AND PROCEED TO TOMATO HA<br/>TAXI RANK IN WARWICK AVENUE. RESTRICTION: NO PICKING UP OF PASSENGERS ALONG WEST STREET.</li> <li>3. SWINTON ROAD (S.J. SMITH HOSTEL) TO DURBAN FROM SWINTON ROAD RANK EITHER ACROSS TO LEICESTER ROAD, RIGHT GRIMSBY ROAD T<br/>JOIN SOUTH COAST ROAD, OR RIGHT PENDLEBURY ROAD, LEFT TO SOUTH COAST ROAD, LEFT M7, RIGHT SARNIA ROAD, RIGHT UMBILO ROAD,<br/>RIGHT BEREA ROAD, LEFT WARWICK AVENUE, RIGHT ALICE STREET, RIGHT SOLDIERS WAY, TURN LEFT TO COMMERCIAL ROAD, RIGHT INTO FILE STREET. AND PROCEED TO SOLDIERS WAY TAXI RANK (WARWICK AVENUE) WEST<br/>STREET, RIGHT INTO PINE STREET. RIGHT INTO FILE STREET, AND PROCEED TO SOLDIERS WAY, MANK (WARWICK AVENUE) WEST<br/>STREET, RIGHT INTO MILLIAWS ROAD, LEFT INTO MORRE ROAD, LEFT M7, RIGHT SARNIA ROAD, RIGHT INTO FILE STREET, RIGHT STREET, AND PROCEED TO SOLDIERS WAY, MANK (WARWICK AVENUE) WEST<br/>STREET, RIGHT INTO WILL AND ROAD, LEFT INTO MINCE AURING NO TO HALL TAXI RANK (WARWICK AVENUE) WEST<br/>STREET, RIGHT INTO WILL AND ROAD, LEFT INTO MOORE ROAD, INTO HUMLA ROAD HALL TAXI RANK (WARWICK AVENUE) WEST<br/>STREET, RIGHT INTO WILL AND ROAD, LEFT INTO MOORE ROAD, INTO HU</li></ol> |             |   |  |
| 12.2 | 2202IW2202IU00053720 - LAMONTVILLE TO MEREBANK<br>FROM LAMONTVILLE / GIJIMA / MATHEBULA ROAD, JOIN LUSHEZI ROAD, TURN LEFT INTO HADEBE STREET, RIGHT INTO MBHELE STREET AND JOING<br>MHLONGO ROAD, LEFT INTO HULL ROAD OR RIGHT INTO KAULA ROAD, LEFT INTO KULU STREET, LEFT INTO GWALA STREET, RIGHT INTO HULL ROAD<br>AND INTO PENDLEBURY ROAD, TURN LEFT INTO LEICESTER ROAD, LEFT INTO KULU STREET, LEFT INTO GWALA STREET, RIGHT INTO HULL ROAD<br>AND INTO PENDLEBURY ROAD, LEFT INTO SOUTH COAST ROAD, LEFT INTO GRIMSBY ROAD, LEFT INTO LEICESTER, RIGHT INTO GRIMSBY ROAD, LEFT INTO<br>SOUTH COAST ROAD AND PROCEED TO AN APPROVED TAXI RANK ON SOUTH COAST ROAD.<br>RETURN JOURNEY - DURBAN TO LAMONTVILLE TAMATO HALL TAXI RANK (WARWICK AVENUE) WEST STREET, RIGHT INTO WILLIAMS ROAD, LEFT<br>INTO MOORE ROAD, INTO INKOSI ALBERT LUTHULI FREEWAY (M4), LEFT INTO HIMALAYAS ROAD, OFF RAMP, RIGHT INTO HIMALAYAS ROAD, INTO<br>PENDLEBURY ROAD, INTO HULL ROAD AND PROCEED TO LAMONTVILLE OR IN REVERSE<br>SOLDIERS WAY, RIGHT INTO PINE STREET, LEFT INTO BROAD STREET, RIGHT INTO SMITH STREET INTO INKOSI ALBERT LUTHULI FREEWAY (M4)<br>FIELD STREET, LEFT INTO LEOPOLD STREET, LEFT INTO MARKET ROAD, INTO WILLIAMS ROAD, LEFT INTO MOORE ROAD, INTO INKOSI ALBERT<br>LUTHULI (M4), LEFT INTO LEOPOLD STREET, LEFT INTO MARKET ROAD, INTO WILLIAMS ROAD, LEFT INTO MOORE ROAD, INTO INKOSI ALBERT<br>LUTHULI (M4), LEFT INTO HIMALAYAS ROAD, OFF-RAMP RIGHT INTO HIMALAYA ROAD, PENDLEBURY ROAD, INTO HULL ROAD AND PROCEED TO<br>LAMONTVILLE.  |             |   |  |
| 12.3 | 2206LS2202IW00053721 - SOLDIER'S WAY TAXI RANK TO LAMONTVILLE.<br>FROM SOLDIERS WAY, RIGHT INTO PINE STREET, LEFT INTO BROAD STREET, RIGHT INTO SMITH STREET INTO INKOSI ALBERT LUTHULI FREEWAY<br>(M4) FIELD STREET, LEFT INTO LEOPOLD STREET, LEFT INTO MARKET ROAD, INTO WILLIAMS ROAD, LEFT INTO MOORE ROAD INTO INKOSI ALBERT<br>LUTHULI (M4) LEFT INTO HIMALAYA ROAD OFF-RAMP, RIGHT INTO HIMALAYA ROAD, PENDLEBURY ROAD INTO HULL ROAD AND PROCEED TO<br>LAMONTVILLE USING ROUTES (1) OR (4).   |             |   |  |
| 12.4 | 2206LS2206LS00053882 - CHARTER SERVICE<br>FROM LAMONTVILLE TAXI RANK TO POINT WITHIN THE PROVINCE OF   | KZN ONLY. N | O PICKING UP OR SETTING DOWN OF PASSENGERS EN ROUTE.                            |  |

|      | transport           Department:           Transport           Province of KwaZulu-Natal   |   | GAZETTE<br>LGKZNG48-2023-MAR<br>REGION: ALL  |
|------|---|---|--|
| 1)   | Application Number: APP0151487  | 2)  | Gazette Number: LGKZNG48-2023-MAR  |
| 3)   | Applicant: ZV ZWANE<br>ID NO. 6205070436083<br>Association: WAAIHOEK TAXI ASSOCIATION   | 4)  | Applicant Address:<br>2559 RIDDELLROAD<br>STEADVILLE<br>LADYSMITH  |
|      |   |   | 3370   |
| 5)   | Existing Licence Holder: NOT APPLICABLE<br>ID NO. NOT APPLICABLE  | 6)  | Existing Licence Holder Address:<br>NOT APPLICABLE   |
| 7)   | Type of application: NEW OPERATING LICENCE  | 8)  | Operating Licence Number: NOTAVAILABLE   |
| 9)   | Vehicle Type: MINIBUS   | 10)   | 1 X 15 (SEATED) + 0 (STANDING)   |
| 11)  | Region: UTHUKELA  |   |  |
| 12.1 | SGWEJE SECONDARY SCHOOL BACK TO HELPMEKAAR ROAD, T  | ECONDARY SCHOO<br>/UKENI TO WAAIHO<br>N LEFT TO PLAZA T<br>UGLAS MAWENI HIO<br>URN LEFT TO SOMS<br>LPMEKAAR ROAD, 3 | DL, BACK TO HELPMEKAAR ROAD TURN LEFT TO SOMSHOEK<br>DEK NOCHAZA, FITTY PARK, BACK TO HELMEKAAR ROAD, JOIN<br>AXI RANK (DROP OFF AND PICK UP), BACK LYLLE STREET TO<br>SH SCHOOL, EZIHLABATHINI, TURN LEFT TO HELPMEKAAR ROAD,<br>SHOEK, SPANDITHON, BACK TO HELPMEKAAR ROAD, TO<br>STEDVILLE (DROP OFF AND PICK UP), STRAIGHT TO CRAWSHAW |
| 12.2 |   |   | STRAIGHT TO CRAWSHAW STREET TOLYLLE STREET, TURN LEFT<br>ET TO ILLING STREET TAXI RANK AND RETURN ALONG THE SAME   |
| 12.3 | KZPRERC2758418 - WAAIHOEK TO LADYSMITH<br>FROM WAAIHOEK NOQHAZA TO HELPMEKAAR ROAD N11, CRAW<br>PASSENGERS BACK TO LYLLE STREET TO ILLING ROAD TAXI RA  |   |  |
|      | ALTERNATIVE:<br>FROM WAAIHOEK NOQHAZA TO HELPMEKAAR TO SHEPSTONE R<br>C.F.C.C. BACK TO HYDE STREET AND FAIRDOUGH STREET, LEF<br>TO MURCHISON STREET, TURN LEFT TO ALEXANDRA STREET AN<br>BACK TO ILLING ROAD TAXI RANK AND RETURN ALONG THE SAM | T TO EGERTON STR<br>D CROSS MURCHI  | REET, RIGHT DIAMANA STREET, CONVENT STREET TURN RIGHT<br>SON TO PORT ROAD, LEFT TO BATTERY STREET, TO HOSPITAL   |

|       | <b>transport</b> Department:         Transport         Province of KwaZulu-Natal  |   | GAZETTE<br>LGKZNG48-2023-MAR<br>REGION: ALL   |  |  |  |
|-------|---|---|---|--|--|--|
| 1)    | Application Number: APP0151489  | 2)  | Gazette Number: LGKZNG48-2023-MAR   |  |  |  |
| 3)    | Applicant: KJ NZAMA<br>ID NO. 7801016307088<br>Association: KRANSKOP TAXI ASSOCIATION   | 4)  | Applicant Address:<br>MXHOSA AREA EMABOVINI<br>KRANSKOP<br>3268   |  |  |  |
| 5)    | Existing Licence Holder: NOT APPLICABLE<br>ID NO. NOT APPLICABLE  | 6)  | Existing Licence Holder Address:<br>NOT APPLICABLE  |  |  |  |
| 7)    | Type of application: NEW OPERATING LICENCE  | 8)  | Operating Licence Number: NOTAVAILABLE  |  |  |  |
| 9)    | Vehicle Type: MINIBUS   | 10)   | 1 X 15 (SEATED) + 0 (STANDING)  |  |  |  |
| 11)   | Region: UMGUNGUNDLOVU   |   |   |  |  |  |
| 12.1  | 2202C722068T10054174 - KRANSKOP TO PIETERMARITZBURG AND F   | RETURN  |   |  |  |  |
|       | FROM KRANSKOP TAXI RANK TURN RIGHT ALWYN STREET AND JO<br>R33 TO LEFT MISPAH R33 DELIVER PASSENGERS TO PIETERMARIT<br>PIETERMARITZBURGIN CHURCH STREET AND DELIVER THE PASSE  | ZBURG ON R33  | ROAD, PICK AND DROP NEW HANOVER, MPOLWENI UNTIL   |  |  |  |
| 12.2  | 2207KA1205GJ10054181 - KRANSKOP TO JOHANNESBURG AND RET   | URN.  |   |  |  |  |
|       | FROM KRANSKOP TAXI RANK JOIN ALWYN STREET AND TURN RIGH<br>WEENEN, JOIN R104 TO N11, FROM N11 TO N3 AND M1 IN JOHANNE<br>COMMITION INTO WANDERES TAXI AND RETURN.   |   |   |  |  |  |
| 12.3  | 2207KA22027Q10054167 - KRANSKOP TO STANGER AND RETURN.  |   |   |  |  |  |
|       | FROM KRANSKOP TAXI RANK TO ALWYN STREET AND TURN TO MAIN ROAD, FROM MAIN ROAD TURN LEFT R74 PASS MAPHUMALO STRAIGHT TO<br>STANGER AT STANGER R74 TURN RIGHT KINGSHAKA ROAD AND LEFT LINK ROAD FROM LINK ROAD TURN RIGHT TO BALCOMB STREET AND RIGHT<br>TO STANGER TAXI RANK AND RETURN. |   |   |  |  |  |
| 12.4  | 2207KA2202C700054172 - KRANSKOP TO GREYTOWN. FROM KRANS<br>MAIN ROAD AND TURN RIGHT R74 STRAIGHT TO GREYTOWN FROM<br>STREET TO GREYTOWN TAXI RANK AND RETURN.   | KOP TAXI RANK<br>DURBAN STRE                        | TURN RIGHT ALWYN STREET, FROM ALWYN STREET TURN RIGHT<br>ET TURN LEFT MAIKLAND STREET AND TURN RIGHT SARGEANT |  |  |  |
| 12.5  | 2207KA2206LS10054162 - KRANSKOP TO DURBAN AND RETURN:   | 07KA2206LS10054162 - KRANSKOP TO DURBAN AND RETURN: |   |  |  |  |
|       | FROM KRANSKOP TAXI RANK TURN RIGHT TO ALWYN STREET, FRO<br>STANGER, FROM STANGER JOIN N2 STRAIGHT TO DURBAN FROM N<br>ROAD AND TURN RIGHT TO LEOPOLD ROAD FROM THERE TO M13 F<br>NORTH COAST ALICE STREET TO YMCA RANK IN DURBAN AND RET  | N2 TURN LEFT T<br>BEREA, TURN RI                    | O M41 AND TURN LEFT TO M4. JOIN M17 FROM M4 TO UMNGENI  |  |  |  |
| 12.6  | 2207KA2206WA10054166 - FROM KRANSKOP TO MANDINI AND RETU  | IRN   |   |  |  |  |
|       | FROM KRANSKOP TAXI RANK TO ALWYN STREET FROM ALWYN STR<br>R102, FROM R102 TOP P415 AND TURN RIGHT TO P459 AND LEFT M  | ANDINI TAXI RAI                                     | NK AND RETURN.  |  |  |  |
| 12.7  | 2207KA2207EP10054176 - KRANSKOP TO NKANDLA AND RETURN. FI<br>ROAD, FROM MAIN ROAD TURN LEFT P162 PICK AND DROP MAKHAI<br>THEN RIGHT TO NKANDLA TAXI RANK AND RETURN.  |   |   |  |  |  |
| 12.8  | 2207KA2207KA00054169 - KRANSKOP TO MAPHUMALO AND RETURM   | ۱.  |   |  |  |  |
|       | FROM KRANSKOP TAXI RANK JOIN ALWYN STREET AND RIGHT MAI<br>DROP RIGHT TO KWAMAPHUMALO. FROM R74 TURN RIGHT D893 TO  |   |   |  |  |  |
| 12.9  | 2207KA2207KA00054178 - KRANSKOP TO NTUNJAMBALI AND RETUR  | N.  |   |  |  |  |
|       | FROM KRANSKOP TAXI RANK TURN RIGHT ALWYN STREET TO MAIN<br>AND DROP AND RETURN.   |   | EFT TO MAIN ROAD STRAIGHT TO D1338 NTUNJAMBILI RANK PICK  |  |  |  |
| 12.10 | 2207KA2207KA00054180 - KRANSKOP TO NDONDONDWANE AND RE  | TURN  |   |  |  |  |
|       | FROM KRANSKOP TAXI RANK TURN RIGHT ALWYN STREET AND TH<br>NDONDONWANE TAXI RANK USING D881 AND RETURN - PICK AND  | en to main ro.<br>Drop.                             | AD , TAKE LEFT FROM ALWYN AND PASS NTUNJAMBILI TO   |  |  |  |
| 12.11 | 2207KA2207XJ10054164 - KRANSKOP TO EMPANGENI AND RETURN   |   |   |  |  |  |
|       | FROM KRANSKOP TAXI RANK TO ALWYN STREET TURN RIGHT TO N<br>P110, TURN LEFT TO R102, FROM P110 STRAIGHT TO GINGINDLOVU<br>RAIL TAXI RANK OFF LOAD AND CONTINUE TO EMPANGENI TOP RA<br>ROAD TO MAXWELL STREET AND THEN TURN LEFT TO BYNNE STR   | I AND LEFT R66<br>NK. FROM EMPA                     | TO RIGHT R102 AGAIN STRAIGHT TO EMPANGENI, AT EMPANGENI   |  |  |  |

|               |  | transport  |   | GAZETTE  |  |
|---------------|--|--|---|--|--|
| $\mathcal{Q}$ |  | Department:  |   | LGKZNG48-2023-MAR  |  |
| 4             |  | Transport<br>Province of KwaZulu-Natal   |   | REGION: ALL  |  |
|               |  |  |   |  |  |
| 1)            |  | nber: APP0151492   | 2)  | Gazette Number: LGKZNG48-2023-MAR  |  |
| 3)            | Applicant: A DL<br>ID NO. 7709055<br>Association: KF |  | 4)  | Applicant Address:<br>P O BOX 92<br>KRANSKOP<br>3268   |  |
| 5)            | Existing Licenc<br>ID NO. NOT APP                    | e Holder: NOT APPLICABLE<br>PLICABLE   | 6)  | Existing Licence Holder Address:<br>NOT APPLICABLE   |  |
| 7)            | Type of applica                                      | tion: NEW OPERATING LICENCE  | 8)  | Operating Licence Number: NOTAVAILABLE   |  |
| 9)            | Vehicle Type: N                                      | IINIBUS  | 10)   | 1 X 15 (SEATED) + 0 (STANDING)   |  |
| 11)           | Region: UMGUN  | NGUNDLOVU  |   |  |  |
| 12.1          | 2202C722068T1  | 0054174 - KRANSKOP TO PIETERMARITZBURG AN  | D RETURN  |  |  |
|               | R33 TO LEFT M  | SPAH R33 DELIVER PASSENGERS TO PIETERMAR   | RITZBURG ON R33 F                               | ROM MAIN ROAD TURN RIGHT R74 AND THEN TURN LEFT AHERNS<br>ROAD, PICK AND DROP NEW HANOVER, MPOLWENI UNTIL<br>O MASUKWANA TAXI ASSOCIATION AND RETURN.  |  |
| 12.2          | 2207KA1205GJ1  | 0054181 - KRANSKOP TO JOHANNESBURG AND R   | ETURN.  |  |  |
|               | WEENEN, JOIN   |  |   | D STRAIGHT TO R74 TURN RIGHT AT R74 PASS GREYTOWN TO<br>1 JOIN JOE SLOVO STREET TO ANDERSON STREET AND THEN TO   |  |
| 12.3          | 2207KA22027Q1  | 0054167 - KRANSKOP TO STANGER AND RETURN   |   |  |  |
|               | STANGER AT S   |  |   | MAIN ROAD TURN LEFT R74 PASS MAPHUMALO STRAIGHT TO<br>ROM LINK ROAD TURN RIGHT TO BALCOMB STREET AND RIGHT   |  |
| 12.4          | MAIN ROAD ANI  | 2207KA2202C700054172 - KRANSKOP TO GREYTOWN. FROM KRANSKOP TAXI RANK TURN RIGHT ALWYN STREET, FROM ALWYN STREET TURN RIGHT<br>MAIN ROAD AND TURN RIGHT R74 STRAIGHT TO GREYTOWN FROM DURBAN STREET TURN LEFT MAIKLAND STREET AND TURN RIGHT SARGEANT<br>STREET TO GREYTOWN TAXI RANK AND RETURN. |   |  |  |
| 12.5          | 2207KA2206LS1  | 0054162 - KRANSKOP TO DURBAN AND RETURN:   |   |  |  |
|               | STANGER. FRO<br>ROAD AND TUR                         | M STANGER JOIN N2 STRAIGHT TO DURBAN FROM  | A N2 TURN LEFT TO<br>3 BEREA, TURN RIG          | RIGHT TO MAIN ROAD, AND THEN TURN LEFT TO R74 DOWN TO<br>D M41 AND TURN LEFT TO M4, JOIN M17 FROM M4 TO UMNGENI<br>GHT TO WARWICK AVENUE ROM M13 BEREA AND THEN JOIN M4  |  |
| 12.6          | 2207KA2206WA   | 10054166 - FROM KRANSKOP TO MANDINI AND RE   | TURN  |  |  |
|               |  | DP TAXI RANK TO ALWYN STREET FROM ALWYN S<br>D2 TOP P415 AND TURN RIGHT TO P459 AND LEFT   |   | HT TO MAIN TURN ELFT KWAJIM R74 TIO P110 AND TURN LEFT<br>IK AND RETURN.   |  |
| 12.7          | ROAD, FROM M   |  |   | TAXI RANK TURN RIGHT ALWYN STREET AND LEFT TO MAIN<br>NE AND NSUZE AREA TO NKANDLA TURN RIGHT HADEBE STREET  |  |
| 12.8          | 2207KA2207KA0  | 0054169 - KRANSKOP TO MAPHUMALO AND RETU   | RN.   |  |  |
|               | FROM KRANSKO<br>DROP RIGHT TO                        | DP TAXI RANK JOIN ALWYN STREET AND RIGHT M<br>D KWAMAPHUMALO. FROM R74 TURN RIGHT D893   | AIN ROAD, FROM N<br>TO MAPHUMALO T              | IAIN ROAD TURN LEFT R74 PASS KWAMXHOSA RANK PICK AND<br>AXI RANK AND RETURN.   |  |
| 12.9          | 2207KA2207KA0  | 0054178 - KRANSKOP TO NTUNJAMBALI AND RETI   | JRN.  |  |  |
|               | AND DROP AND   | RETURN.  |   | EFT TO MAIN ROAD STRAIGHT TO D1338 NTUNJAMBILI RANK PICK   |  |
| 12.10         | 2207KA2207KA0  | 0054180 - KRANSKOP TO NDONDONDWANE AND F   | RETURN  |  |  |
|               | NDONDONWAN   | E TAXI RANK USING D881 AND RETURN - PICK AN  | D DROP.   | AD , TAKE LEFT FROM ALWYN AND PASS NTUNJAMBILI TO  |  |
| 12.11         | 2207KA2207XJ1  | 0054164 - KRANSKOP TO EMPANGENI AND RETUR  | N   |  |  |
|               | P110, TURN LEF<br>RAIL TAXI RANK                     | T TO R102, FROM P110 STRAIGHT TO GINGINDLO   | VU AND LEFT R66 <sup>-</sup><br>RANK, FROM EMPA | THEN TURN LEFT TO P74, FROM P74 TURN LEFT AT KWAJIM TO<br>TO RIGHT R102 AGAIN STRAIGHT TO EMPANGENI, AT EMPANGENI<br>MGENI RAIL TAXI RANK TURN RIGHT TO TANNER ROAD TO MAIN<br>RIGHT TO EMPANGENI TOP RANK AND RETURN. |  |

|       |   | <b>transport</b><br>Department:<br>Transport<br><b>Province of KwaZulu-Natal</b>   |                          | GAZETTE<br>LGKZNG48-2023-MAR<br>REGION: ALL  |
|-------|---|--|--------------------------|--|
| 1)    | Application Num   | per: APP0151499  | 2)                       | Gazette Number: LGKZNG48-2023-MAR  |
| 3)    | Applicant: SS NE<br>ID NO. 800110609<br>Association: KRA  |  | 4)                       | Applicant Address:<br>P O BOX 387<br>KRANSKOP<br>3268  |
| 5)    | Existing Licence<br>ID NO. NOT APPL   | Holder: NOT APPLICABLE<br>ICABLE   | 6)                       | Existing Licence Holder Address:<br>NOT APPLICABLE   |
| 7)    | Type of application   | on: NEW OPERATING LICENCE  | 8)                       | Operating Licence Number: NOTAVAILABLE   |
| 9)    | Vehicle Type: MIN   | NIBUS  | 10)                      | 1 X 15 (SEATED) + 0 (STANDING)   |
| 11)   | Region: UMGUNG  | GUNDLOVU   |                          |  |
| 12.1  | 2202C722068T100   | 54174 - KRANSKOP TO PIETERMARITZBURG AND RETU  | IRN                      |  |
|       | R33 TO LEFT MISI  |  | RG ON R33                | ROM MAIN ROAD TURN RIGHT R74 AND THEN TURN LEFT AHERNS<br>ROAD, PICK AND DROP NEW HANOVER, MPOLWENI UNTIL<br>O MASUKWANA TAXI ASSOCIATION AND RETURN.  |
| 12.2  | 2207KA1205GJ100   | 54181 - KRANSKOP TO JOHANNESBURG AND RETURN.   |                          |  |
|       | WEENEN, JOIN R1   | 2 TAXI RANK JOIN ALWYN STREET AND TURN RIGHT AT<br>104 TO N11, FROM N11 TO N3 AND M1 IN JOHANNESBUR<br>WANDERES TAXI AND RETURN. | ' MAIN ROA<br>RG FROM M  | D STRAIGHT TO R74 TURN RIGHT AT R74 PASS GREYTOWN TO<br>1 JOIN JOE SLOVO STREET TO ANDERSON STREET AND THEN TO   |
| 12.3  | 2207KA22027Q100   | 54167 - KRANSKOP TO STANGER AND RETURN.  |                          |  |
|       | FROM KRANSKOP TAXI RANK TO ALWYN STREET AND TURN TO MAIN ROAD, FROM MAIN ROAD TURN LEFT R74 PASS MAPHUMALO STRAIGHT TO<br>STANGER AT STANGER R74 TURN RIGHT KINGSHAKA ROAD AND LEFT LINK ROAD FROM LINK ROAD TURN RIGHT TO BALCOMB STREET AND RIGHT<br>TO STANGER TAXI RANK AND RETURN. |  |                          |  |
| 12.4  | MAIN ROAD AND   | 154172 - KRANSKOP TO GREYTOWN. FROM KRANSKOP<br>FURN RIGHT R74 STRAIGHT TO GREYTOWN FROM DUR<br>TOWN TAXI RANK AND RETURN.       | TAXI RANK<br>BAN STREI   | TURN RIGHT ALWYN STREET, FROM ALWYN STREET TURN RIGHT<br>ET TURN LEFT MAIKLAND STREET AND TURN RIGHT SARGEANT  |
| 12.5  | 2207KA2206LS100   | 54162 - KRANSKOP TO DURBAN AND RETURN:   |                          |  |
|       | STANGER. FROM<br>ROAD AND TURN  | STANGER JOIN N2 STRAIGHT TO DURBAN FROM N2 TU  | JRN LEFT T<br>A, TURN RI | I RIGHT TO MAIN ROAD, AND THEN TURN LEFT TO R74 DOWN TO<br>O M41 AND TURN LEFT TO M4, JOIN M17 FROM M4 TO UMNGENI<br>GHT TO WARWICK AVENUE ROM M13 BEREA AND THEN JOIN M4  |
| 12.6  | 2207KA2206WA10  | 054166 - FROM KRANSKOP TO MANDINI AND RETURN   |                          |  |
|       | R102, FROM R102   | TOP P415 AND TURN RIGHT TO P459 AND LEFT MANDI   | NI TAXI RAI              |  |
| 12.7  | ROAD, FROM MAI  |  |                          | YTAXI RANK TURN RIGHT ALWYN STREET AND LEFT TO MAIN<br>NE AND NSUZE AREA TO NKANDLA TURN RIGHT HADEBE STREET   |
| 12.8  | 2207KA2207KA000   | 054169 - KRANSKOP TO MAPHUMALO AND RETURN.   |                          |  |
|       |   | P TAXI RANK JOIN ALWYN STREET AND RIGHT MAIN RO<br>(WAMAPHUMALO. FROM R74 TURN RIGHT D893 TO MAI                                 |                          | VAIN ROAD TURN LEFT R74 PASS KWAMXHOSA RANK PICK AND<br>AXI RANK AND RETURN.   |
| 12.9  | 2207KA2207KA000   | 054178 - KRANSKOP TO NTUNJAMBALI AND RETURN.   |                          |  |
|       | FROM KRANSKOF<br>AND DROP AND R   |  | AD, TURN L               | EFT TO MAIN ROAD STRAIGHT TO D1338 NTUNJAMBILI RANK PICK   |
| 12.10 | 2207KA2207KA000   | 054180 - KRANSKOP TO NDONDONDWANE AND RETUR  | N                        |  |
|       | NDONDONWANE   | TAXI RANK USING D881 AND RETURN - PICK AND DROI  | o main Ro.<br>P.         | AD , TAKE LEFT FROM ALWYN AND PASS NTUNJAMBILI TO  |
| 12.11 | 2207KA2207XJ100   | 54164 - KRANSKOP TO EMPANGENI AND RETURN   |                          |  |
|       | P110, TURN LEFT<br>RAIL TAXI RANK (   | TO R102, FROM P110 STRAIGHT TO GINGINDLOVU AND   | LEFT R66                 | THEN TURN LEFT TO P74, FROM P74 TURN LEFT AT KWAJIM TO<br>TO RIGHT R102 AGAIN STRAIGHT TO EMPANGENI, AT EMPANGENI<br>MGENI RAIL TAXI RANK TURN RIGHT TO TANNER ROAD TO MAIN<br>RIGHT TO EMPANGENI TOP RANK AND RETURN. |

|       |   | transport<br>Department:   |  | GAZETTE<br>LGKZNG48-2023-MAR   |
|-------|---|--|--|--|
| 4     | ALL               | Transport<br><b>Province of KwaZulu-Natal</b>  |  | REGION: ALL  |
| 1)    | Application Nur                                       | nber: APP0151511   | 2)                                     | Gazette Number: LGKZNG48-2023-MAR  |
| 3)    | Applicant: CN M<br>ID NO. 86041259<br>Association: BE |  | 4)                                     | Applicant Address:<br>PO BOX 58604<br>ST FAITH<br>4242   |
| 5)    | Existing Licenc<br>ID NO. 66020454                    | e Holder: PD MZIMBOMVU<br>414080   | 6)                                     | Existing Licence Holder Address:<br>PO BOX 122<br>HIBBERDENE<br>4220   |
| 7)    | Type of applicat                                      | tion: NORMAL TRANSFER  | 8)                                     | Operating Licence Number: LGKZN1003001555  |
| 9)    | Vehicle Type: M                                       |  | 10)                                    | 1 X 15 (SEATED) + 0 (STANDING)   |
| 11)   | Region: UGU-O   |  |  |  |
| 12.1  | 22067A22067A0   | 0052420 - MAHLOMENYAMA TO PORT SHEPSTONE   | =                                      |  |
|       | FROM APPROVE  | ED TAXI RANK IN MAHLOMENYAMA INTO A2384 IN<br>URN ALONG THE FORWARD ROUTE IN REVERSE.  | TO, P68/2, INTO P3                     | 1, INTO APPROVED TAXI RANK IN PORT SHEPSTONE. OFFLOAD,   |
| 12.2  | 22067A22067A0   | 0052421 - NQCAZOLO TO PORT SHEPSTONE   |  |  |
|       | APPROVED TAX<br>ALONG P68/1 IN<br>ROUTE IN REVE       | TO P68/2, INTO P3-1, INTO APPROVED TAXI RANK   | AD A2338 ROAD, IN<br>TAXI RANK IN POF  | ITO D923 AT THE T-JUNCTION TURN LEFT INTO P68/1, PROCEED<br>IT SHEPSTONE. OFFLOAD, LOAD AND RETURN ALONG FORWARD   |
| 12.3  | 22067A22067A0   | 0052422 - EMABHELENI TO PORT SHEPSTONE   |  |  |
|       | FROM APPROVI<br>P68/2, INTO P3-                       | ED TAX RANK IN EMABHELENI PROCEED ALONG I<br>1, INTO APPROVED TAXI RANK IN PORT SHEPSTO                                      | 0923, INTO D1115, I<br>NE. OFFLOAD, LO | NTO A2340 AND AT THE T-JUNCTION, TURN LEFT INTO P68/1, INTO AD AND RETURN ALONG FORWARD ROUTE IN REVERSE.          |
| 12.4  |   | 0052412 - ST WILLIAMS TO PORT SHEPSTONE  |  |  |
|       | INTO P68/2, INTO                                      | ED TAXI RANK IN ST WILLIAM TURN INTO D924, AN<br>O P3-1, INTO APPROVED TAXI RANK IN PORT SHE                                 | PSTONE. OFFLOAD                        | D923. PROCEED ALONG D923 INTO P68/1. PROCEED ALONG P68/1<br>D, LOAD AND RETURN ALONG THE FORWARD ROUTE IN REVERSE  |
| 12.5  |   | 0052413 - ST FAITHS TO PORT SHEPSTONE  |  | CEED ALONG P68/2, INTO P3-1, INTO APPROVED TAXI RANK IN  |
|       | PORT SHEPSTC  | ONE. OFFLOAD, LOAD AND RETURN ALONG THE F  | ORWARD ROUTE I                         | N REVERSE.   |
| 12.6  |   | 0052414 - ENQANQALA TO PORT SHEPSTONE  |  |  |
|       | ALONG P68/1, IN                                       | ED TAXI RANK IN ENQANQALA TURN INTO D921, P<br>NTO P68/2. PROCEED ALONG P68/2, INTO P3-1 INT<br>RWARD ROUTE IN REVERSE.      | ROCEED ALONG D<br>O APPROVED TAXI      | 921 AND AT THE T-JUNCTION, TURN RIGHT INTO P68/1. PROCEED<br>RANK IN PORT SHEPSTONE. OFFLOAD, LOAD AND RETURN      |
| 12.7  | 22067A22067A0   | 0052415 - EMVUZANA TO PORT SHEPSTONE   |  |  |
|       | INTO P68/2. PR  | ED TAXI RANK IN EMVUZANA INTO A2366 AT THE "<br>OCEED ALONG INTO P68/2, INTO P3-1, INTO AN AF<br>ROUTE IN REVERSE.           | T-JUNCTION TURN                        | RIGHT INTO D1115 OR INTO D945 AND / OR PROCEED WITH D1115,<br>IK IN PORT SHEPSTONE. OFFLOAD, LOAD AND RETURN ALONG |
| 12.8  | 22067A22067A0   | 0052417 - EMVUZANA TO PORT SHEPSTONE   |  |  |
|       | INTO P68/2, PR0                                       | ED TAXI RANK IN EMVUZANA INTO A2366 AT THE<br>DCEED ALONG INTO P68/2, INTO P3-1, INTO AN AP<br>ROUTE IN REVERSE.             | T-JUNCTION TURN<br>PROVED TAXI RAN     | RIGHT INTOD1115 OR INTO D945 AND / OR PROCEED WITH D1115,<br>K IN PORT SHEPSTONE. OFFLOAD, LOAD AND RETURN ALONG   |
| 12.9  | 22067A22067A0   | 0052418 - NYAMANDE TO PORT SHEPSTONE   |  |  |
|       | JUNCTION TURI   | ED TAXI RANK IN NYAMANDE INTO D859, AT THE 1<br>N RIGHT INTO P68/2, PROCEED ALONG P68/2, INTO<br>S FORWARD ROUTE IN REVERSE. | -JUNCTION TURN<br>D P3-1 INTO APPRO    | INTO A2899. PROCEED ALONG A2899 INTO A2900 AND AT THE T-<br>IVED TAX RANK IN PORT SHEPSTONE. OFFLOAD, LOAD AND     |
| 12.10 | 22067A22067A0   | 0052419 - ST. FAITHS MISSION TO PORT SHEPSTO   | DNE                                    |  |
|       | FROM APPROVE  | ED TAXI RANK IN ST. FAITHS MISSION TURN RIGH<br>D TAXI RANK IN PORT SHEPSTONE. OFFLOAD, LO                                   | T INTO D925, INTO<br>DAD AND RETURN A  | A2337, INTO A2337, INTO D1054, INTO A2331, INTO P68/2 INTO P3-1<br>ALONG THE FORWARD ROUTE IN REVERSE.             |
| 12.11 | 22067A22067A0   | 0052423 - MAWULENI TO PORT SHEPSTONE   |  |  |
|       | THE T-JUNCTIO   |  | D ALONG P68/2 INT                      | NI, INTO D859. PROCEED ALONG D859 AND PASS DWESHULU, AT<br>O P3-1, INTO APPROVED TAXI RANK IN PORT SHEPSTONE.      |

|           |  | <b>transport</b> Department: Transport Province of KwaZulu-Natal |     | <b>GAZETTE</b><br>LGKZNG48-2023-MAR<br>REGION: ALL    |
|-----------|--|--|-----|---|
| 1)        | Application Nun  | nber: APP0151517   | 2)  | Gazette Number: LGKZNG48-2023-MAR                     |
| 3)        | Applicant: MJ N<br>ID NO. 66012854<br>Association: NC  | 12085  | 4)  | Applicant Address:<br>P.O BOX 9979<br>VRYHEID<br>3100 |
| 5)        | Existing Licence<br>ID NO. NOT APP   | 9 Holder: NOT APPLICABLE<br>LICABLE                              | 6)  | Existing Licence Holder Address:<br>NOT APPLICABLE    |
| 7)        | Type of applicat   | ion: NEW OPERATING LICENCE                                       | 8)  | Operating Licence Number: NOTAVAILABLE                |
| 9)<br>11) | Vehicle Type: M<br>Region: UTHUK   |  | 10) | 1 X 4 (SEATED) + 0 (STANDING)                         |
| 12.1      | KZPRERC2904193 - FROM HOUSE NO.5513 NEWSTAND BHEKUZULU, VRYHEID TO ARRANGED PICK-UP POINTS WITHIN 50KM RADIUS DIRECT AND RETURN. |  |     |   |

|      |   | <b>transport</b><br>Department:<br>Transport<br><b>Province of KwaZulu-Natal</b> |                 | GAZETTE<br>LGKZNG48-2023-MAR<br>REGION: ALL              |
|------|---|--|-----------------|--|
| 1)   | Application Num                                       | nber: APP0151518   | 2)              | Gazette Number: LGKZNG48-2023-MAR                        |
| 3)   | Applicant: NS N<br>ID NO. 90011060<br>Association: NC | 75087  | 4)              | Applicant Address:<br>P.O BOX 379<br>VRYHEID<br>3100     |
| 5)   | Existing Licence<br>ID NO. NOT APP                    | Holder: NOT APPLICABLE<br>LICABLE  | 6)              | Existing Licence Holder Address:<br>NOT APPLICABLE       |
| 7)   | Type of applicat                                      | ion: NEW OPERATING LICENCE   | 8)              | Operating Licence Number: NOTAVAILABLE                   |
| 9)   | Vehicle Type: M                                       | OTORCAR  | 10)             | 1 X 4 (SEATED) + 0 (STANDING)                            |
| 11)  | Region: UTHUK   | ELA  |                 |  |
| 12.1 | KZPRERC290414<br>AND RETURN.                          | 4 - FROM HOUSE NO.893 GAMBUSHE STREET, B   | HEKUZULU, VRYHE | EID TO ARRANGED PICK-UP POINTS WITHIN 50KM RADIUS DIRECT |

|      | <b>transport</b> Department:         Transport         Province of KwaZulu-Natal |     | GAZETTE<br>LGKZNG48-2023-MAR<br>REGION: ALL                   |  |
|------|--|-----|---|--|
| 1)   | Application Number: APP0151523   | 2)  | Gazette Number: LGKZNG48-2023-MAR                             |  |
| 3)   | Applicant: PS NGCOBO<br>ID NO. 7603015397080<br>Association: NOT AVAILABLE       | 4)  | Applicant Address:<br>P O BOX 375<br>PIETERMARITZBURG<br>3201 |  |
| 5)   | Existing Licence Holder: NOT APPLICABLE<br>ID NO. NOT APPLICABLE                 | 6)  | Existing Licence Holder Address:<br>NOT APPLICABLE            |  |
| 7)   | Type of application: NEW OPERATING LICENCE                                       | 8)  | Operating Licence Number: NOTAVAILABLE                        |  |
| 9)   | Vehicle Type: MINIBUS  | 10) | 1 X 15 (SEATED) + 0 (STANDING)                                |  |
| 11)  | Region: UMGUNGUNDLOVU  |     |   |  |
| 12.1 |  |     |   |  |

|      |   | <b>transport</b><br>Department:<br>Transport<br><b>Province of KwaZulu-Natal</b>  |  | <b>GAZETTE</b><br>LGKZNG48-2023-MAR<br>REGION: ALL  |
|------|---|---|--|---|
| 1)   | Application Nur   | nber: APP0151526  | 2)   | Gazette Number: LGKZNG48-2023-MAR   |
| 3)   | Applicant: FN S<br>ID NO. 71100353<br>Association: MH   |   | 4)   | Applicant Address:<br>SAHLUMBE AREA<br>LADYSMITH<br>3370  |
| 5)   | Existing Licence<br>ID NO. NOT APP  | e Holder: NOT APPLICABLE<br>PLICABLE  | 6)   | Existing Licence Holder Address:<br>NOT APPLICABLE  |
| 7)   | Type of applicat  | ion: NEW OPERATING LICENCE  | 8)   | Operating Licence Number: NOTAVAILABLE  |
| 9)   | Vehicle Type: M   | INIBUS  | 10)  | 1 X 15 (SEATED) + 0 (STANDING)  |
| 11)  | Region: UTHUK   | ELA   |  |   |
| 12.1 | FROM MHLUMA<br>HLONYANA, STF<br>SCHOOL, LADYS<br>NHLALAKAHLE 1<br>ROAD, TURN LE<br>STREET, INTO G<br>CONVENT STRE | AIGHT TO WEENEN TAXI RANK (ONLY DROPPING<br>SMITH ROAD, TURN LEFT EZINKANTOLO, KWA SHE<br>MISSION, BACK TO LADYSMITH ROAD, TURN RIG<br>FT TO HELPMEKAAR ROAD, TURN LEFT TO N1 TC<br>ROUP, BACK TO HYDE STREET AND FAIRDOUGH<br>ET (DROP OFF), TURN RIGHT TO MURCHISON STF | NE, MANGWENI, M<br>OF PASSENGERS<br>IZI RESIDENTS, FR<br>IT MAHLABATHIN<br>O SHEPSTONE RO/<br>STREET, TURN LE<br>REET, TURN LEFT | WHLONGAMVULA, LUDIMBI PRIMARY SCHOOL, TURN LEFT<br>ALLOWED ) KWAMANKANDANE, TO NTOKOZWENI PRIMARY<br>ROM EZINKANTOLO BACK TO LADYSMITH ROAD, TURN RIGHT<br>I RESIDENTS NEAR HADEBE RESIDENTS, BACK TO LADYSMITH<br>AD, TURN LEFT TO FAIRDOUGH STREET TURN RIGHT TO HYDE<br>EFT TO EGERTON DRIVE, TURN RIGHT TO DIAMANA STREET,<br>TO ALEXANDRA STREET, TURN RIGHT TO LYLLE STREET, TO<br>D INTO ILLING ROAD TAXI RANK AND RETURN ALONG THE SAME |

|           | transport         Department:         Transport         Province of KwaZulu-Natal  |                    | GAZETTE<br>LGKZNG48-2023-MAR<br>REGION: ALL   |
|-----------|--|--------------------|---|
| 1)        | Application Number: APP0151532   | 2)                 | Gazette Number: LGKZNG48-2023-MAR   |
| 3)        | Applicant: RZ MOLEFE<br>ID NO. 7502101061081<br>Association: MPUMALANGA AND DISTRICT TAXI ASSOCIATION  | 4)                 | Applicant Address:<br>P O BOX 59<br>HAMMARSDALE<br>3700   |
| 5)        | Existing Licence Holder: SH MOLEFE<br>ID NO. 4703065609088   | 6)                 | Existing Licence Holder Address:<br>P O BOX11701<br>HAMMERSDALE<br>KWAZULU NATAL<br>KWA-ZULU NATAL<br>3700          |
| 7)        | Type of application: DECEASED TRANSFER AND NEW OPERATING LICENCE   | 8)                 | Operating Licence Number: LKNKZN0120479   |
| 9)<br>11) | Vehicle Type: MINIBUS TAXI<br>Region: DURBAN WEST  | 10)                | 1 X 9-16 (SEATED) + 0 (STANDING)  |
| 12.1      | 22065P22068T10052032 - MPUMALANGA - PIETERMARITZBURG (VIA CHURCI   | H STRE             | ET).  |
|           | INBOUND: FROM MPUMALANGA, P385, N3, N3/P338 (UMLAAS ROAD) INTERC<br>CHURCH, MASUKWANA (EAST), BOOM STREET TO BOOM / RETIEF TAXI TEP  | HANGE              | , N3, MARKET ROAD INTERCHANGE, N3, BHAMBATHA (GREYTOWN),<br>(KPC0013).  |
|           | OUTBOUND: FROM BOOM / TAXI TERMINAL (KPC0013), BOOM STREET, MAS<br>ROAD), INTERCHANGE, N3, P385.   | UKWAN              | IA STREET (EAST), ECHO ROAD, ORTHMANN, N3, N3/P338 (UMLAAS  |
|           | ALTERNATIVE – INBOUND  |                    |   |
|           | <ul> <li>(A) P385, N3, P418, CHURCH STREET, VR PLANK SQUARE (CAMPERDOWN T<br/>P338 (UMLAAS ROAD) INTERCHANGE, N3, MARKET ROAD INTERCHANGE, N<br/>BOOM.</li> <li>(B) P385, N3, P418, CHURCH STREET, VR PLANK SQUARE (CAMPERDOWN T<br/>P338 (UMLAAS ROAD), INTERCHANGE, N3, MARKET ROAD INTERCHANGE, N<br/>PIETERMARITZ STREET, PINE STREET, BOOM STREET.</li> </ul> | 3, BHAN<br>AXI RAN | /BATHA (GREYTOWN), CHURCH STREET, MASUKWANA (EAST),<br>NK KPX 0021), VR PLANK SQUARE, SHEPSTONE, BISHOP, P418, N3 / |
|           | ALTERNATIVE – OUTBOUND,  |                    |   |
|           | (A) BOOM STREET, MASUKWANA (EAST), ECHO, ORTHMANN, N3, N3 / P338 (<br>SQUARE, SHEPSTONE, BISHOP, P418, N3, P385.   | UMLAA              | S ROAD) INTERCHANGE, P418, CHURCH STREET, VR PLANK  |
|           | RESTRICTIONS:<br>ALONG MARKET ROAD, OFF-RAMP TO MARKET ROAD, ON-RAMP, ONLY OFF<br>PASSENGERS ALONG THIS SECTION OF THE ROUTE IS NOT PERMITTED.   |                    | NG OF PASSENGERS IS PERMITTED. THE LOADING OF   |
| 12.2      | 22065P22065F10052033 - MPUMALANGA – CAMPERDOWN.  |                    |   |
|           | INBOUND: FROM MPUMALANGA.<br>ROUTE: P385, N3, P418, CHURCH STREET, VR PLANK SQUARE TO CAMPERI  | DOWN T             | AXI RANK – ADJACENT TO CAMPERDOWN STATION (KPC 0021).   |
|           | OUTBOUND: FROM CAMPERDOWN TAXI RANK – ADJACENT TO CAMPERDO<br>ROUTE: VR PLANK SQUARE, SHEPSTONE, BISHOP, P418, N3, P385 TO MPUN  |                    |   |
| 12.3      | 22065P22065Q00052034 - MPUMALANGA TAXI RANK TO CATO RIDGE AND A  | BBATOI             | R.  |
|           | FROM MPUMALANGA TAXI RANK – MEYIWA MAIN ROAD, TURN LEFT 2011 S<br>3, TURN LEFT P423 / EDDY HAGAN, DRIVE INTO CATO RIDGE ABBATTOIR TA   |                    |   |
| 12.4      | 22065P22065P00052035 - MPUMALANGA TAXI RANK TO UMLAAS ROAD.  |                    |   |
|           | INBOUND: FROM MPUMALANGA TAXI RANK, TURN RIGHT TO MEYIWA MAIN<br>P385, TURN LEFT R603.<br>ROUTE: GEORGEDALE, CATO RIDGE, CAMPERDOWN DESTINATION UMLAA:   |                    |   |
|           | OUTBOUND: FROM UMLAAS ROAD, R603, N3, MPUMALANGA / INCHANGA / C<br>MEYIWA MAIN ROAD.   |                    |   |
| 12.5      | ROUTE: CAMPERDOWN, CATO RIDGE, GEORGEDALE DESTINATION MPUM/<br>22065P2202EN10052039 - MPUMALANGA TAXI RANK TO ESTCOURT.  | ALANGA             | A TOWNSHIP (ALL SECTIONS INCLUDING EMALANGENI).   |
| 12.0      | INBOUND: FROM MPUMALANGA TAXI RANK TO ESTCOURT.<br>INBOUND: FROM MPUMALANGA TAXI RANK, TURN RIGHT TO MEYIWA MAIN<br>HARDING STREET, ALEXANDRA STREET TO ESTCOURT TAXI RANK.  | ROAD,              | GEORGEDALE ROAD, JOIN R103,N3, OFF RAMP ESTCOURT,   |
|           | OUTBOUND: FROM ESTCOURT TAXI RANK – ALEXANDRA STREET – HARDIN<br>RIDGE, OFF RANK JOIN R103, TURN RIGHT GEORGEDALE ROAD – MEYIW,<br>EMALANGENI).  |                    |   |
| 12.6      | 22065P22019O10052040 - MPUMALANGA TAXI RANK TO MATATIELE.  |                    |   |
|           | INBOUND: FROM MPUMALANGA TAXI RANK, TURN RIGHT TO MEYIWA ROAE<br>PIETERMARITZBURG, AND TURN OFF TO R56 UMLAAS ROAD.<br>ROUTE: RICHMOND, IXOPO, UMZIMKHULU, KOSTAD TO OFFLOAD MATATIEI  |                    |   |
|           | OUTBOUND: FROM MATATIELE TAXI RANK, STATION ROAD, MARKET ROAD,<br>ROUTE: UMLAAS ROAD, CAMPERDOWN, CATO RIDGE GEORGEDALE TO MI  | 56 TO I            | UMLAAS ROAD   |
| 12.7      | 22065P22065P00052043 - MPUMALANGA TO HAMMERSDALE   |                    |   |
|           | FROM (ORIGIN): MPUMALANGA TAXI RANK ON MEYIWA MAIN ROAD, TURN L<br>TURN KELY ROAD, TURN LEFT ANDERSON ROAD ELANGENI INDUSTRIES AI<br>MPUMALANGA (INCLUDING EMALANGENI)   |                    |   |

-

|       |                 | <b>transport</b> Department: Transport Province of KwaZulu-Natal                                   | GAZETTE<br>LGKZNG48-2023-MAR<br>REGION: ALL  |
|-------|-----------------|--|--|
| 12.8  | 22065P2206RK0   | 0052046 - MPUMALANGA TAXI RANK TO PINETOWN.  |  |
|       | N3, LEFT M13, P |  | FT 2011 STREET, TURN RIGHT 74095 STREET, TURN RIGHT P385, TURN RIGHT<br>N OLD MAIN ROAD, RIGHT ANDERSON ROAD, LEFT TURN STANFIELD LANE,<br>LE ROUTE TO ALL UNITS WITHIN MPUMALANGA.                                  |
| 12.9  | 22065K2206R40   | 0052047 - MPUMALANGA TO WESTMEAD.  |  |
|       | PASS MARIANH    | ILL TOLL PLAZA, LEFT RICHMOND ROAD, LEFT WESTM   | 2011 STREET, TURN RIGHT 74095 STREET, TURN RIGHT P385, TURN RIGHT N3,<br>IEAD ROAD, LEFT ALEXANDER ROAD, RIGHT TRAFFORD ROAD, LEFT RICHMOND<br>RCIAL ROAD AND RETURN BACK ON THE SAME ROUTE TO ALL UNITS WITHIN      |
| 12.10 | 22065K2206LS00  | 0052048 - MPUMALANGA TAXI RANK TO DURBAN.  |  |
|       | PASS MARRIAN    | HILL TOLL PLAZA, OR N3, LEFT M13, LEFT OLD MAIN R<br>ORTH, RIGHT INTO BEREA ROAD, INTO WEST STREET | 2011 STREET, TURN RIGHT 74095 STREET, TURN RIGHT P385, TURN RIGHT N3,<br>OAD PINETOWN, RIGHT STAPLETON ROAD, LEFT M13, LEFT N3, TURN LEFT INTO<br>, LEFT TURN RUSSELL STREET AND RANK AT THE INTERSECTION OF RUSSELL |
|       | ALTERNATIVE R   | OUTE.  |  |
|       | TURN SMITH ST   |  | REET, TURN RIGHT INTO GREY STREET, BECOMING BROAD STREET, RIGHT<br>TO RANK AS ABOVE, RETURN TRIP – FROM RANK AT THE INTERSECTION OF<br>S ON THE SAME ROUTE AS THE FORWARD TRIP.                                      |

|      |   | transport   |                          | GAZETTE   |
|------|---|---|--------------------------|---|
| 5    |   | Department:<br>Transport  |                          | LGKZNG48-2023-MAR   |
| -    | ALL                           | Province of KwaZulu-Natal   |                          | REGION: ALL   |
| 1)   | Application Nur   | nber: APP0151545  | 2)                       | Gazette Number: LGKZNG48-2023-MAR   |
| 3)   | Applicant: NQM<br>ID NO. 8507280 <sup>7</sup><br>Association: IX0 |   | 4)                       | Applicant Address:<br>P O BOX 789<br>IXOPO<br>3276  |
| 5)   | Existing Licence<br>ID NO. 76121054                               | e Holder: ME NDLOVU<br>137086   | 6)                       | Existing Licence Holder Address:<br>P O BOX 789<br>IXOPO<br>KWA-ZULU NATAL<br>3276  |
| 7)   | Type of applicat  | tion: RENEWAL AND DECEASED TRANSFER   | 8)                       | Operating Licence Number: LGKZN0503000692   |
| 9)   | Vehicle Type: M   |   | 10)                      | 1 X 15 (SEATED) + 0 (STANDING)  |
| 11)  | Region: HARRY   | GWALA   |                          |   |
| 12.1 | FROM IXOPO TA<br>PROCEED TO S                                     | 0051101 - IXOPO TO RICHMOND<br>XXI RANK TURN RIGHT INTO P312 AFTER 1KM TURN LEF<br>HEPTONE STREET AND NELSON STREET TAXI RANKS. N<br>HE SAME ROUTE. | T INTO R56<br>NO PICKING | CROSSING UMKOMAAS RIVER BRIDGE INTO RICHMOND AND AND DROPPING PASSENGERS ALONG THE ROUTE. RETURN TO   |
| 12.2 | 22069U22069U0   | 0051097 - IXOPO TO MADZIKANE  |                          |   |
|      | P122 ROAD AND<br>PASSENGERS),                                     | 6KM INTO P46 ROAD TO P8-3 ROAD TURN LEFT FROM I   | P89 ROAD IN              | D P231 ROAD ABOUT 30KM ON THE P231 ROAD TURN LEFT INTO<br>ITO CREIGHTON VILLAGE (PICKING AND DROPPING OF<br>8 AND DROPPING PASSNGERS ALONG THE ROUTE. RETURN TO       |
| 12.3 | 22069U22069U0   | 0051091 - IXOPO TO BLAZIUS STORE  |                          |   |
|      |   | XI RANK, TURN RIGHT INTO P 312, TURN LEFT TO P23-<br>ASSENGERS AND RETURN TO IXOPO TAXI RANK USING  |                          | OONNYBROOK VILLAGE TO BLAZIUS STORE, WITH PICKING & ROUTE.  |
| 12.4 | 22069U22068T10  | 0051090 - IXOPO TO PIETERMARITZBURG   |                          |   |
|      | RICHMOND, THO<br>TURN RIGHT IN                                    | ORNVILLE INTO ALEXANDER ROAD, PIETERMARITZBURG  | G TURN LEF               | ) CROSSING UMKOMAAS RIVER BRIDGE; PASS OUTSIDE<br>T DURBAN ROAD - CHIEF ALBERT LUTHULI (COMMERCIAL) STREET,<br>HOFF STREET, INTO PROFESSOR NYEMBEZI (SYMMONDS) CENTER |
| 12.5 | 22069U22069U0   | 0051096 - IXOPO TO LUFAFA   |                          |   |
|      |   | XXI RANK TURN RIGHT INTO P23–1 ROAD AFTER 15KM T<br>10 INTO LUFAFA. PICKING AND DROPPING PASSENGERS   |                          | INTO D64 ROAD AND ALTERNATIVE ROAD INTO LUFAFA A3394,<br>E ROUTE. RETURN TO IXOPO IS THE SAME ROUTE.  |
| 12.6 | 22069U22069U0   | 0051092 - IXOPO TO HIGHFLATS  |                          |   |
|      | TURN LEFT INTO  | XI RANK TURN RIGHT INTO P312 ROAD, AFTER 2KM TUI<br>D THE HIGHFLATS TAXI RANK. PICKING-UP AND DROPPI<br>S THE FORWARD ROUTE.                        | RN RIGHT IN<br>NG OFF OF | TO P 22-2 ROAD TO HIGHFLATS AND ABOUT 25KM FROM IXOPO<br>PASSENGERS ALONG THE ROUTE. RETURN TO IXOPO USING THE  |
| 12.7 | 22069U2206LS10  | 0051133 - IXOPO TAXI RANK TO DURBAN.  |                          |   |
|      | THORNVILLE IN   |   | DUTCH RO                 | ) CROSSING UMKOMAAS RIVER BRIDGE; PASS RICHMOND,<br>AD, LEFT INTO MARKET STREET, PASS BEREA RAILWAY STATION,<br>ND RETURN ALONG FORWARD ROUTE IN REVERSE.             |

|           | transport   |   | GAZETTE   |
|-----------|---|---|---|
| 9         | Department:   |   | LGKZNG48-2023-MAR   |
| 4         | Transport<br>Province of KwaZulu-Natal  |   | REGION: ALL   |
| 1)        | Application Number: APP0151551  | 2)  | Gazette Number: LGKZNG48-2023-MAR   |
| 3)        | Applicant: BE MDLALOSE  | _)<br>4)  | Applicant Address:  |
|           | ID NO. 6301016052082<br>Association: NQUTHU DISTRICT PIONEERS TAXI ASSOC.   | .,  | P.O BOX 436<br>NQUTHU<br>3135   |
| 5)        | Existing Licence Holder: NOT APPLICABLE<br>ID NO. NOT APPLICABLE  | 6)  | Existing Licence Holder Address:<br>NOT APPLICABLE  |
| 7)        | Type of application: NEW OPERATING LICENCE  | 8)  | Operating Licence Number: LGKZN0203000589   |
| 9)<br>11) | Vehicle Type: MINIBUS<br>Region: UMZINYATHI   | 10)   | 1 X 15 (SEATED) + 0 (STANDING)  |
| 12.1      | 2007GY2207GY20050419 - CONDITIONS/RESTRICTIONS<br>1. PASSENGERS MAY BE PICKED UP AND / OR SET DOWN ONLY DESI<br>2. ON THE INBOUND TRIP TO DURBAN, PIETERMARITZBURG, EMPANO<br>PASSENGERS MAY BE PICKED UP ON ROUTE FROM LEAVING THE MA<br>3. ON THE RETURN TRIP TO NQUTHU, NO PASSENGERS MAY BE SET<br>4. ENTRY OR RANKING ON PRIVATE PROPERTY IS NOT PERMITTED W<br>MUST BE SUPPLIED TO THE BOARD BEFORE UPLIFTING THE OPERAT<br>5. WITHOUT HAVING ENTERED INTO AN AGREEMENT WITH THE OTHE<br>(B) OF ACT 22 OF 2000, PICKING UP OR SETTING DOWN OF PASSENG<br>BE SUPPLIED TO THE BOARD.<br>6. AT RANKS, WHETHER ON-STREET OR OFF-STREET, ONLY THE TA)<br>THE RANK, EXCESS VEHICLES MUST HOLD ELSEWHERE AT DESIGNA<br>7. RANK PERMITS OR LETTERS OF AUTHORTY MUST BE PRODUCED<br>PARTICULAR MAJOR TOWNS AND CITIES AND IN PARTICULAR IN RES<br>8. THE VEHICLE MUST BE COVERED BY MOTOR VEHICLE INSURANCE<br>9. THE ALLOCATION OF ANY ROUTE OR PORTION OF HE ROUTE IS SU | SENI, NEWCAS<br>AGISTERIAL OI<br>DOWN UNTIL<br>VITHOUT THE '<br>I'ING LICENCE<br>ER OPERATOR<br>ERS ON SUCH<br>KIS THAT CAN<br>TED HOLDING<br>WHEN UPLIFT<br>PECT OF INTE<br>ABJECT TO TH | TLE, VRYHEID, DUNDEE, LADYSMITH, AND JOHANNESBURG NO<br>"NQUTHU UNTIL REACHING THE DESTINATION RANK.<br>REACHING THE MAGISTERIAL DISTRICT OF NQUTHU.<br>WRITTENPERMISSION OF THE LANDLORD, A COPY OF WHICH<br>S ON A COMMON ROUTE, AS CONTEMPLATED BY SECTION 88 (2)<br>ROUTE IS NOT PERMITTED. A COPY OF SUCH AGREEMENT MUST<br>BE ACCOMMODATED IN THE DEMARCATED AREA MAY OCCUPY<br>ARREARS.<br>ING, IN RESPECT OF ALL RANKS IN MUNICIPAL ARREARS, IN<br>R.PROVINCIAL DESTINATIONS.<br>PERSONAL LIABILITY INSURANCE.<br>E CONDITION THAT HAS BEEN APPROVED AND ALLOCATED IN |
| 12.2      | GOOD FAITH AND SUCH ROUTE WILL BE INVALID SHOULD IT TRANSP<br>DUE TO IT HAVING BEEN APPROVED BASED ON INCORRECT OR FALS<br>SUCH INSTANCE THE OPERATING LICENCE MUST BE RETURNED TO<br>2207GY2206KU10047656 - NQUTU TO DURBAN<br>FROM NQUTHU TAXI RANK INTO AND ALONG R68 TO BABANANGO, RI<br>THROUGH ESHOWE, PROCEED ALONG R66, RIGHT INTO R102 TO NGII<br>STANGER AND TO N2, RIGHT INTO R1020/N2 AND PROCEED DIRECT T<br>STATION AND PROCEED ALONG WIMGENI ROAD INTO SOLDIERS WA<br>SMITH STREET, RIGHT INTO WARWICK AVENUE, INTO UNIVERSITY AV  | SE INFORMATI<br>THE BOARD F<br>IGHT INTO R34<br>NGINDLOVU A<br>O DURBAN IN<br>Y, RIGHT INTC<br>ENUE TAXI R4   | ON SUPPLIED TO THE BOARD, OR AS A RESULT OF AN ERROR. IN<br>OR CORRECTION.<br>PASSING THROUGH MELMOTH, RIGHT INTO R66 PASSING<br>ND PROCEED TO STANGER ALONG R102,PASSING THROUGH<br>TO R102 INTO UMNGENI ROAD (R102) SETTING DOWN AT DURBAN<br>1 LEOPOLD STREET, LEFT INTO MARKET STREET,RIGHT INTO<br>NK AND RETURN ALONG WARWICK AVENUE, RIGHT INTO ALICE  |
| 12.3      | STREET, LEFT INTO ALBERT STREET, RIGHT INTO UMNGENI ROAD AN<br>2207GY2202BQ10047668 - NQUTU TO NEWCASTLE<br>FROM NQUTHU TAXI RANK INTO AND ALONG INTO AND ALONG P54 TI<br>NEWCASTLE,INTO ALLEN STREET AT THE LAST ROBOT TURN LEFT AI<br>FORWARD ROUTE IN REVERSE.   | O BLOOD RIVE  | R,INTO R34(P41),INTO R37,LEFT INTO N11 AND PROCEED TO   |
| 12.4      | 2207GY2207J510047669 - NQUTHU TO EMONDLO<br>FROM NQUTHU TO EMONDLO TAXI RANK ALONG P54,TURN OFF AT M<br>ROUTE AND RETURN ALONG THE FORWARD ROUTE IN REVERSE.  | IASONDO CRC   | SSING WHICH BECOMES R9 PICKING UP AND DROPPING OFF EN   |
| 12.5      | 2207GY2207J510047671 - NQUTHU TO VRYHEID  |   |   |
|           | FROM NQUTHU INTO AND ALONG P54, TURN OFF AT MASONDO CROS<br>BECOMES R14 AND PROCEED TO JUNCTION OF VRYHEID AND MELMI<br>VRYHEID.AT THE FIRST ROBOT, TURN RIGHT AND SHORT LEFT VRYH  | OTH ROADS W   | HICH BECOMES R43 AND PROCEED TO UTRECHT STREET IN   |
| 12.6      | 2207GY2207EP10047677 - NQUTHU TO NKANDLA<br>FROM NQUTHU TAXI RANK INTO AND ALONG R68 TO FORT LOUIS,INT  |   |   |
|           | THE FORWARD ROUTE IN REVERSE.   |   |   |
| 12.7      | 2207GY1205GJ10047654 - NQUTU TO JOHANNESBURG<br>FROM NQUTHU TAXI RANK R66 PROCEED TO MNYANDU CROSSING T<br>LANDMAN, JOINING R68, RIGHT INTO AND LONG N11, BY PASS NEWC,<br>DAN PIENAAR STREET (R543) INTO AND ALONG R23 TO STANDERTON<br>KROG STREET INTO R23 BY PASSING GREYLINGSTAD AND BALFOUR<br>VOSLOORUS TAXI RANK AND PROCEED INTO AND ALONG N17 TO GE<br>AND ALONG N12, PEASE ROAD INTO BARA CITY TAXI RANK AND RETI  | ASTLE AND PF<br>N,PASSING TH<br>TOWARDS HE<br>RMISTON TAX   | ROCEEDING THROUGH VOLKRUST ALONG JOUBERT STREET INTO<br>ROUGH STANDERTON, ALONG BOTHA STREET, LOMBARD STREET,<br>IDELBERG, TURN RIGHT INTO N3, PROCEED DIRECT INTO<br>I RANK, OFF LOADING ONLY AND PROCEED DIRECT TO M2 INTO  |
| 12.8      | 2207GY1205GJ10047655 - NQUTU TO JOHANNESBURG CBD<br>FROM NQUTU TAXI RANK INTO R34 TO BLOODRIVER, BYPASSING UTF  | RECHT,RIGHT   | INTO N11 AND PROCEED AS IN ROUTE (JOHANNESBURG)   |
| 12.9      | 2207GY2207GY00047657 - NQUTU TO EMPANGENI<br>FROM NQUTHU TAXI RANK ALONG THE SAME ROUTE AS IN 3ABOVE,<br>R34,WHICH BECOMES MAIN ROAD AND PROCEED DIRECT TO EMPAN  |   |   |
| 12.10     |   |   |   |
|           | FROM NQUTHU TAXI RANK, INTO P36/2 INTO R68, LEFT INTO R33 INTO<br>RETURN TO NQUTHU ALONG THE FORWARD ROUTE IN REVERSE.  | O VICTORIA ST   | REET, RIGHT INTO SMITH STREET INTO DUNDEE TAXI RANK AND   |
| 12.11     | 2207GY2207J510047659 - NQUTU TO NONDWENI<br>FROM NQUTHU TAXI RANK TO NONDWENI TAXI RANK ALONG MAIN RU<br>UP AND SETTING DOWN PASSENGERS EN ROUTE.   | OAD (P36-2 AN   | ID RETURN ALONG THE FORWARD ROUTE IN REVERSE.(PICKING   |
| 12.12     | 2207J52207J500047660 - NONDWENI TO VRYHEID<br>FROM NONDWENI INTO ALONG P63-2,LEFT INTO R48(P59-4) AND PRO<br>R34 AND PROCEED INTO AND ALONG EAST STREET,LEFT INTO CHUR<br>FORWARD ROUTE IN RESERVE.   |   |   |

|       |   | transport   | GAZETTE  |
|-------|---|---|--|
| 02    |   | Department:   | LGKZNG48-2023-MAR  |
|       |   | Transport   |  |
| 14    | State                                       | Province of KwaZulu-Natal   | REGION: ALL  |
| 12.13 | 2207GY2206YH1                               | 0047661 - NQUTHU TO ULUNDI  |  |
|       | T-JUNCTION FR                               |   | ED ALONG R68 TO BABANANGO ALONG R68, TURN LEFT TO GRAVEL ROAD P432 DOWN TO A<br>TO AND R34, LEFT INTO AND ALONG R66 INTO ULUNDI TAXI RANK AND RETURN WITH SOME   |
| 12.14 | 2207GY2202DH1                               | 0047662 - NQUTHU TO LADYSMITH   |  |
|       | KAREL LANDMA                                | N STREET, JOINING R68 AND PROCEED AL  | LEFT INTO R33 TO DUNDEE, PASSING THROUGH DUNDEE ALONG VICTORIA STREET, INTO<br>ONG R68, BYPASSING GLENCOE, LEFT INTO ALONG N11-2 TO LADYSMITH. AT THE FIRST<br>O ILLING ROAD TAXI RANK AND RETURN ALONG THE FORWARDS ROUTE IN REVERSE  |
| 12.15 | 2207GY22068T10                              | 0047663 - NQUTHU TO PIETERMARITZBURG  |  |
|       | BECOMES R33/F<br>BYPASSING COL              | R68 VIA GLENCOE R1YSMITH TURN LEFT A<br>LENSO INTO N3 AND PROCEED DIRECT TO<br>HT INTO CHURCH STREET AND PROCEEDS | D LADYSMITH. UPON ENTERING LAD TO PIETERMARITZBURG VIA DUNDEE VIA WHICH<br>T THE FIRST TRAFFIC LIGHT INTO AND ALONG R44 INTO P325 BECOMING P544,INTO R103<br>PIETERMARITZBURG. ENTERING PIETERMARITZBURG LEFT INTO THE CHURCH STREET<br>INTO THE APPROVED TAXI RANK OFF CHURCH STREET AND RETURN ALONG THE |
| 12.16 | FROM NQUTHU                                 | 0047664 - NQUTU TO QHUDENI<br>TAXI RANK INTO AND ALONG R68 AND AN<br>WARD ROUTE IN REVERSE.                       | D TURN RIGHT INTO P16/3 TO P32 KWABALOYI QHUDENI AND RETURN TO NQUTHU WITH   |
| 12.17 |   | 0047665 - SIBONGILE TO NQUTU<br>E ALONG L1993 INTO R68 AND PROCEED I  | NTO NQUTHU TAXI RANK AND RETURN.   |
| 12.18 |   | 0047666 - MABULULWANE TO NQUTU<br>.WANE SUB TAXI RANK INTO AND ALONG I  | 1297 INTO R68 AND PROCEED TO NQUTHU TAXI RANK AND RETURN.  |
| 12.19 | 2207GY2207GY0<br>FROM KWAMBA<br>FORWARD ROU |   | 347, RIGHT INTO P54 AND PROCEED TO NQUTHU TAXI RANK AND RETURN ALONG THE   |
| 12.20 |   |   | HT INTO R68 AND PROCEED TO NQUTHU TAXI RANK AND RETURN ALONG THE FORWARD   |
| 12.21 |   | 10047674 - SILUTSHANA TO NQUTU<br>ANA SUB RANK INTO AND ALONG R68 TO N  | QUTHU TAXI RANK AND RETURN ALONG THE FORWARD ROUTE IN RESERVE  |
| 12.22 |   | 0047675 - HLATHI DAM TO NQUTU<br>AM SUB RANK INTO AND ALONG R68 TO N  | QUTHU TAXI RANK AND RETURN ALONG THE FORWARD ROUTE IN RESERVE.   |
| 12.23 |   |   | N LEFT INTO R68 AND PROCEED TO NQUTHU TAXI RANK AND RETURN ALONG THE   |
| 12.24 |   |   | JRN INTO R68 AND PROCEED TO NQUTHU TAXI RANK AND RETURN ALONG THE FORWARD  |
| 12.25 |   | 0050375 - MABULULWANE TO NQUTU<br>WANE SUB TAXI RANK INTO AND ALONG E   | 1297 INTO R68 AND PROCEED TO NQUTHU TAXI RANK AND RETURN.  |
| 12.26 |   | 0050409 - HLAZAKAZI TO NQUTHO<br>ZI SUB TAXI RANK INTO AND ALONG D1362  | R, INTO R68 AND PROCEED TO NQUTHU TAXI RANK AND RETURN.  |
| 12.27 |   | 0050410 - MBOKODWENI TO NQUTU<br>WE TO NQUTHU INTO AND ALONG L1992, I   | NTO R68 PROCEED TO NQUTHU TAXI RANK AND RETURN.  |

|      | Departm<br>Transport  |                  |     | <b>GAZETTE</b><br>LGKZNG48-2023-MAR<br>REGION: ALL             |
|------|---|------------------|-----|--|
| 1)   | Application Number: APP01   | 51559            | 2)  | Gazette Number: LGKZNG48-2023-MAR                              |
| 3)   | Applicant: NE BHENGU<br>ID NO. 7612256159083<br>Association: INKANYEZI TA   | XI ASSOCIATION   | 4)  | Applicant Address:<br>P O BOX 1389<br>PIETERMARITZBURG<br>3720 |
| 5)   | Existing Licence Holder: NO<br>ID NO. NOT APPLICABLE  | )T APPLICABLE    | 6)  | Existing Licence Holder Address:<br>NOT APPLICABLE             |
| 7)   | Type of application: NEW O  | PERATING LICENCE | 8)  | Operating Licence Number: NOTAVAILABLE                         |
| 9)   | Vehicle Type: MINIBUS   |                  | 10) | 1 X 15 (SEATED) + 0 (STANDING)                                 |
| 11)  | Region: UMGUNGUNDLOVU   | J                |     |  |
| 12.1 | 1 22068T22068T00053223 - INKANYEZI TO PIETERMARITZBURG (VIA DURBAN ROAD)<br>ROUTE 1<br>INBOUND: FROM INKANYEZI TERMINUS - P566 OFF MSUNDUZI (KPX0065) VIA P566 TO END TO P566, RETURN P566, UNNAMED ROAD TO ASIZENZELE<br>SCHOOL, RETURN P566, P477- N3 OR P1-5, CB DOWNES, MARKET, N3-DURBAN, COMMERCIAL, LONGMARKET, RETIEF, BERG.<br>TO : BERG STREET RANK NO.3: PATON TO JAMES (KPX0065)<br>OUTBOUND (RETURN) FROM (ORIGIN): BERG STREET RANK NO.3 - PATON TO JAMES (KPX0065) VIA BERG, EAST, CHURCH, GUMTREE, WILLOW,<br>FITZSIMMONDS, OHRTMANN, N3, P477, P566 TO INKANYEZI TERMINUS- P566 OFF MSUNDUNZI (KX0065) |                  |     |  |

|      |  | <b>transport</b> Department: Transport Province of KwaZulu-Natal   |                                     | GAZETTE<br>LGKZNG48-2023-MAR<br>REGION: ALL   |
|------|--|--|-------------------------------------|---|
| 1)   | Application Nun  | nber: APP0151567   | 2)                                  | Gazette Number: LGKZNG48-2023-MAR   |
| 3)   | Applicant: Z MC<br>ID NO. 82010504<br>Association: MA            |  | 4)                                  | Applicant Address:<br>P O BOX 1077<br>GREYTOWN<br>3250  |
| 5)   | Existing Licence<br>ID NO. NOT APP                               | e Holder: NOT APPLICABLE<br>PLICABLE   | 6)                                  | Existing Licence Holder Address:<br>NOT APPLICABLE  |
| 7)   | Type of applicat   | tion: NEW OPERATING LICENCE  | 8)                                  | Operating Licence Number: NOTAVAILABLE  |
| 9)   | Vehicle Type: M  | INIBUS   | 10)                                 | 1 X 15 (SEATED) + 0 (STANDING)  |
| 11)  | Region: UMGUN  | IGUNDLOVU  |                                     |   |
| 12.2 | PIETERMARITZE<br>LOAD PASSENG<br>2202C72100H310<br>FROM RIET VLE | 3URG, CHURCH STREET, TURN RIGHT TO PIETERM<br>IERS BACK TO MATIMATOLO VIA SAME ROUTE (NO<br>2054928 - RIETVLEI TO PIETERMARITZBURG | IARITZ STREET TO<br>PICKING UP IN G | BY CHURCH STREET AND TURN LEFT TO PIETERMARITZ STREET   |
| 12.3 | 2202C72202C700   | 0054924 - ESHANE TO GREYTOWN   |                                     | IN LEFT TO SURGENT STREET OFFLOAD AND LOAD PASSENGERS   |
| 12.4 | FROM NTEMBIS   | 0054929 - ENTEMBENI TO GREYTOWN<br>WENI VIA D1327 TO R74 PASS WELGEGUND GARAI<br>RANK OFF LOAD AND LOAD BACK TO MATIMATOL          |                                     | N TURN LEFT TO MATLAND STREET RIGHT INTO SURGENT<br>TE.   |
| 12.5 | FROM MBALANE   | 0054930 - MBALANE TO GREYTOWN<br>E VIA D21 PASS GREYTOWN TURN TO R622 TO GRE<br>REET LOAD BACK TO MBALANE VIA SAME ROUTE.          | EYTOWN TURN RI                      | GHT TO DURBAN STREET RIGHT INTO BELL STREET LEFT INTO   |
| 12.6 | FROM MATIMAT   | 0054926 - MATIMATOLO TO DURBAN<br>OLO VIA D1627, TURN LEFT TO R74, PASS WELGE(<br>SURG, JOIN N3 AGAIN TO DURBAN, OFFLOAD PASS      | GUND GARAGE THE                     | IROUGH GREYTOWN, JOIN R33, PASS NEW HANOVER, PASS<br>EA STREET AND LOAD BACK TO MATIMATOLO USING THE SAME |
| 12.7 | FROM SHANE V   | 0054927 - ESHANE TO KRANSKOP<br>IA D1627 PASS AHRENS TURN RIGHT TO R74, TURI<br>IACK TO MATIMATOLO VIA SAME ROUTE.                 | N LEFT TO KRANS                     | KOP , TURN LEFT TO THE RANK OFFLOAD AND LOAD  |

|      |   | <b>transport</b> Department: Transport Province of KwaZulu-Natal  |                           | <b>GAZETTE</b><br>LGKZNG48-2023-MAR<br>REGION: ALL   |  |
|------|---|---|---------------------------|--|--|
| 1)   | Application Nun                                       | nber: APP0151575  | 2)                        | Gazette Number: LGKZNG48-2023-MAR  |  |
| 3)   | Applicant: GL N<br>ID NO. 82020562<br>Association: MA |   | 4)                        | Applicant Address:<br>P O BOX 1057<br>GREYTOWN<br>3250   |  |
| 5)   | Existing Licence<br>ID NO. NOT APP                    | • Holder: NOT APPLICABLE<br>'LICABLE  | 6)                        | Existing Licence Holder Address:<br>NOT APPLICABLE   |  |
| 7)   | Type of applicat                                      | ion: NEW OPERATING LICENCE  | 8)                        | Operating Licence Number: NOTAVAILABLE   |  |
| 9)   | Vehicle Type: M                                       |   | 10)                       | 1 X 15 (SEATED) + 0 (STANDING)   |  |
| 11)  | Region: UMGUN   | IGUNDLOVU   |                           |  |  |
|      | PIETERMARITZE   | OLO VIA D1627, TURN LEFT TO R74, PASS WELGEGUNI<br>URG, CHURCH STREET, TURN RIGHT TO PIETERMARI<br>ERS BACK TO MATIMATOLO VIA SAME ROUTE (NO PICI | Z STREET TO               | HROUGH GREYTOWN AND JOIN R33, PASS NEW HANOVER TO<br>D CHURCH STREET TO RANK (KWAMDAPHUNA), OFFLOAD AND<br>REYTOWN). |  |
| 12.2 |   |   |                           |  |  |
| 12.3 | 2202C72202C70   | 0054924 - ESHANE TO GREYTOWN  |                           |  |  |
|      |   | A D1627 AND R74, PASS WELGEGUND GARAGE TO GR<br>E VIA SAME ROUTE.   | EYTOWN TUP                | RN LEFT TO SURGENT STREET OFFLOAD AND LOAD PASSENGERS  |  |
| 12.4 | 2202C72202C700  | 0054929 - ENTEMBENI TO GREYTOWN   |                           |  |  |
|      |   | WENI VIA D1327 TO R74 PASS WELGEGUND GARAGE T<br>RANK OFF LOAD AND LOAD BACK TO MATIMATOLO VI   |                           | N TURN LEFT TO MATLAND STREET RIGHT INTO SURGENT<br>TE.  |  |
| 12.5 | 2202C72202C700  | 0054930 - MBALANE TO GREYTOWN   |                           |  |  |
|      |   | VIA D21 PASS GREYTOWN TURN TO R622 TO GREYTO<br>REET LOAD BACK TO MBALANE VIA SAME ROUTE.   | WN TURN RI                | GHT TO DURBAN STREET RIGHT INTO BELL STREET LEFT INTO  |  |
| 12.6 | 2202C72207KA00  | 0054926 - MATIMATOLO TO DURBAN  |                           |  |  |
|      | FROM MATIMAT<br>PIETERMARITZE<br>ROUTE.               | OLO VIA D1627, TURN LEFT TO R74, PASS WELGEGUNE<br>SURG, JOIN N3 AGAIN TO DURBAN, OFFLOAD PASSENG   | D GARAGE TH<br>ERS TO BER | IROUGH GREYTOWN, JOIN R33, PASS NEW HANOVER, PASS<br>EA STREET AND LOAD BACK TO MATIMATOLO USING THE SAME            |  |
| 12.7 | 2202C72207KA0   | 0054927 - ESHANE TO KRANSKOP  |                           |  |  |
|      |   | A D1627 PASS AHRENS TURN RIGHT TO R74, TURN LEI<br>ACK TO MATIMATOLO VIA SAME ROUTE.  | FT TO KRANS               | KOP , TURN LEFT TO THE RANK OFFLOAD AND LOAD   |  |

| GAZETTE<br>LGKZNG48-2023-MAR<br>REGION: ALL   |   | <b>transport</b> Department:         Transport         Province of KwaZulu-Natal   |      |
|---|---|--|------|
| umber: LGKZNG48-2023-MAR  | 2)  | Application Number: APP0151583   | 1)   |
| Address:<br>1946<br>H   | 4)  | Applicant: KN MVELASE<br>ID NO. 9205291223085<br>Association: KLIPRIVER TAXI ASSOCIATION   | -,   |
| icence Holder Address:<br>ICABLE  | 6)  | Existing Licence Holder: NOT APPLICABLE<br>ID NO. NOT APPLICABLE   |      |
| Licence Number: NOTAVAILABLE  | 8)  | Type of application: NEW OPERATING LICENCE   | 7)   |
| ATED) + 0 (STANDING)  | 10)   | Vehicle Type: MINIBUS  | 9)   |
|   |   | ) Region: UTHUKELA   | 11)  |
| LOAD AND OFFLOAD, PROCEED TO HELPMEKAAR<br>ND LOAD AND OFF LOAD, TURN RIGHT INTO ALFRED<br>ET, ALTERNATIVELY, PROCEED ALONG ALFRED<br>NTO KING STEED AND LEFT INTO LYELL STREET AND | (AAR ROAD<br>IPSON ROA<br>I LEFT INTO<br>CHISON ANE<br>CHISON ANE | INBOUND.<br>FROM APPROVED TAXI RANK AT SECTION E SUPERMARKET, CHIEF LUTHL<br>P333 ROAD, TURN RIGHT INTO PIETERS ROAD, TURN LEFT TO HELPMEKAZ<br>ROAD, TURN LEFT INTO NEWCASTLE ROAD AND TURN LEFT INTO THOMPS<br>STREET, TURN LEFT INTO CRAWSHAW ROAD INTO LYELL STREET TURN L<br>STREET TURN LEFT INTO MURCHISON STREET OFF LOAD ALONG MURCHI<br>TURN RIGHT INTO LYELL STREET TAXI RANK.<br>OUTBOUND.<br>FROM ILLING ROAD TAXI RANK, TURN RIGHT INTO ALFRED STREET, TURN<br>TURN LEFT INTO D287 ROAD ALONG D287 OFFLOAD AND LOAD, TURN LEFT<br>NB: LOAD AND OFFLOAD AT APPROVED AREAS ONLY. |      |
|   |   |  | 12.2 |
| IRIAL AREA.   | NTO MOSES<br>LA INTO PIE  | INBOUND.<br>FROM SECTION E SUPERMARKET, CHIEF LUTHULI STREET TURN LEFT INT<br>MADIBA, TURN RIGHT INTO RHOLIHLANHLA ROAD, ALONG RHOLIHLANHLA<br>OR  | 12.2 |
| Α   |   | OR<br>FROM SECTION E SUPERMARKET, CHIEF ALBERT LUTHULI STREET, TURN<br>TURN LEFT INTO P333 ROAD, ALONG P333 ROAD, INTO PIETERS INDUSTRI  |      |

|      | <b>transport</b> Department:         Transport         Province of KwaZulu-Natal   |   | GAZETTE<br>LGKZNG48-2023-MAR<br>REGION: ALL  |  |  |  |
|------|--|---|--|--|--|--|
| 1)   | Application Number: APP0151584   | 2)  | Gazette Number: LGKZNG48-2023-MAR  |  |  |  |
| 3)   | Applicant: SI DLUDLA<br>ID NO. 7105055558084<br>Association: KLIPRIVER TAXI ASSOCIATION  | 4)  | Applicant Address:<br>P.O BOX2371<br>LADYSMITH   |  |  |  |
| 5)   | Existing Licence Holder: NOT APPLICABLE<br>ID NO. NOT APPLICABLE   | 6)  | 3370<br>Existing Licence Holder Address:<br>NOT APPLICABLE   |  |  |  |
| 7)   | Type of application: NEW OPERATING LICENCE   | 8)  | Operating Licence Number: NOTAVAILABLE   |  |  |  |
| )    | Vehicle Type: MINIBUS  | 10)   | 1 X 14 (SEATED) + 0 (STANDING)   |  |  |  |
| 1)   | Region: UTHUKELA   |   |  |  |  |  |
| 12.1 | PROCEED ALONG R616, TURN LEFT INTO R74, TURN LEFT INTO KI<br>STREET, ALONG WEST STREET, TURN LEFT INTO APPROVED TAX  | INGSWAY STREET<br>(I RANK IN BERGV<br>RIGHT INTO SOUT | ILLE OUTBOUND: FROM APPROVED TAXI RANK IN BERGVILLE,<br>H STREET, TURN LEFT INTO KINGSWAY STREET, TURN RIGHT INTO  |  |  |  |
| 2.2  | 2100BF2100F510051118 - LADYSMITH TO NEWCASTLE.   |   |  |  |  |  |
|      | INBOUND.   |   |  |  |  |  |
|      | FROM LYELL STREET TAXI RANK TURN LEFT INTO QUEEN STREE'<br>ROAD TURN INTO NEWCASTLE ROAD INTO N11 AND PROCEED AL<br>KIRKLAND STREET TURN RIGHT INTO NEWCASTLE RANK INTO TE   | ONG NEWCASTLE   | LL STREET, TURN LEFT INTO CRAWSHAW ROAD, CRAWSHAW<br>E ROAD N11 AND TURN LEFT INTO ATTEN STREET AND TURN INTO      |  |  |  |
|      | OUTBOUND.  |   |  |  |  |  |
|      | FROM NEWCASTLE TAXI RANK IN TERMINUS STREET AND TURN L<br>NEWCASTLE ROAD N11. PROCEED ALONG NEWCASTLE ROAD N1<br>AND DROP AND TURN RIGHT INTO ALFRED STREET AND TURN LE  | 1 TURN RIGHT INT                                      | O THOMPSON ROAD ALONG THOMPSON ROAD INTO ILLING ROAD   |  |  |  |
| 2.3  | 2100BF2202C710051117 - LADYSMITH TO GREYTOWN.  |   |  |  |  |  |
|      | INBOUND.   |   |  |  |  |  |
|      | FROM LYELL STREET TAXI RANK TURN LEFT INTO QUEEN STREET<br>INTO R103 AND TURN LEFT INTO R74 INTO MUDEN ROAD AND TUR  | T, TURN INTO LYE<br>RN RIGHT INTO BE                  | LL STREET, TURN LEFT INTO N11 AND PROCEED ALONG N11 AND<br>LL STREET, TURN INTO UMHLANGEINI TAXI RANK IN GREYTOWN. |  |  |  |
|      | OUTBOUND.  |   |  |  |  |  |
|      | FROM UMHLANGENI TAXI RANK TURN RIGHT INTO BELL STREET,<br>INTO R74 TURN RIGHT INTO R103 PROCEED ALONG R103 AND TUI<br>RANK.  |   |  |  |  |  |
| 12.4 | 2100BF2202DH00051113 - LADYSMITH TO HARRISMITH.  |   |  |  |  |  |
|      | INBOUND.   |   |  |  |  |  |
|      | LADYSMITH/EMNAMBITHI TO HARRISMITH<br>FROM LVELL STREET TAXI RANK, TURN LEFT INTO QUEEN STREE<br>LYELL STREET TAXI RANK, TURN LEFT INTO QUEEN STREET, TUR<br>INTO PORT ROAD, INTO HARRISMITH ROAD R103, PROCEED ALON<br>RANK IN MARCLEECHNIA STREET.           | RN LEFT INTO LYEI                                     | L STREET, TURN RIGHT INTO KING STREET, ALONG KING STREET   |  |  |  |
|      | OUTBOUND.  |   |  |  |  |  |
|      | FROM HARRISMITH TAXI RANK IN MARCHECHNIA STREET CORNE<br>HARRISMITH ROAD R103, INTO PORT ROAD, INTO KING STREET, A   |   |  |  |  |  |
| 12.5 | 2100BF2202EV10051116 - LADYSMITH/EMNAMBITHI TO WINTERTO  | N<br>T, TURN LEFT INT                                 | D LYELL STREET, TURN LEFT INTO N11 AND PROCEED ALONG N11   |  |  |  |
|      | OUTBOUND:<br>FROM WINTERTON TAXI RANK TURN LEFT INTO R74, TURN RIGHT<br>TURN LEFT INTO N11 AND PROCEED ALONG N11 AND TURN INTO   |   |  |  |  |  |
| 2.6  | 2100BF2207BP10051119 - LADYSMITH TO DUNDEE.  |   |  |  |  |  |
|      | INBOUND.   |   |  |  |  |  |
|      | FROM LYELL STREET TAXI RANK TURN LEFT INTO QUEEN STREE'<br>ROAD N11 PROCEED ALONG NEWCASTLE ROAD N11 AND TURN R<br>AND TURN RIGHT INTO R68 KARILANDMAN STREET, TURN LEFT IN<br>SMITH STREET AND TURN LEFT INTO DUNDEE TAXI RANK.                               | RIGHT INTO R602 F                                     | ROAD ELANDSLAAGTE ALONG R602 ROAD TURN RIGHT INTO R614   |  |  |  |
|      | OUTBOUND.  |   |  |  |  |  |
|      | FROM DUNDEE TAXI RANK TURN RIGHT INTO SMITH STREET, TUF<br>R68 TURN RIGHT INTO KARILANDMAN STREET R68 TURN LEFT INT<br>NEWCASTLE ROAD N11 AND PROCEED ALONG NEWCASTLE ROAT<br>ILLING ROAD AND DROP OFF AND TURN RIGHT INTO ALFRED STR<br>INTO LYELL TAXI RANK. | TO R614 AND PRO<br>D N11 TURN LEFT                    | INTO THOMPSON ROAD. FROM THOMPSON ROAD TURN INTO   |  |  |  |

|       |   | transport  |  | GAZETTE   |
|-------|---|--|--|---|
| Sh    |   |  |  | LGKZNG48-2023-MAR   |
|       |   | Transport Province of KwaZulu-Natal  |  | REGION: ALL   |
|       | SAUL SAUL   | Province of Kwazulu-Natai  |  |   |
| 12.7  | INBOUND FROM<br>INTO HARRISMIT<br>ALONG MAMLOO<br>APPROVED TAX<br>ROAD, PROCEEI | I'H R103, ALONG HARRISMITH R103 ROAL<br>DT STREET INTO PHUTHADITSHABA COR<br>I RANK IN PHUTHADITSHABA, CORNER M<br>D ALONG R527 ROAD, INTO MARCKECHN | D, INTO R527 PROCEED R527, TURN LEFT IN<br>NER MAMDOI STREET AND MOTEBANG ST<br>AMDOI STREET AND MOTEGANG STREET,    | ATE STREET, INTO HARRISMITH ROAD, TURN LEFT<br>NTO MOMLOOT STREET QWAQWA, PROCEED<br>REET TAXI RANK IN QWAQWA OUTBOUND FROM<br>INTO MAMPOI STREET, TURN RIGHT INTO R527<br>PROCEED ALONG HARRISMITH R103, INTO PORT<br>I RANK |
| 12.8  | 2202DH21004R10<br>INBOUND:  | 0051120 - LADYSMITH TO DURBAN  |  |   |
|       | FROM LYELL ST<br>R103 TURN LEFT<br>ALONG CROMPT<br>AND PROCEED A<br>OUTBOUND:   | F INTO N3 AND PROCEED ALONG AND TU<br>TON ROAD BACK INTO N3 PROCEED ALO<br>AND TURN LEFT INTO OSBORNE STREET   | RN LEFT INTO PINETOWN OLD MAIN ROAD<br>NG N3 INTO OLD DUTCH ROAD TURN INTO<br>TAXI RANK.                             | RN INTO N11 AND INTO R103 AND PROCEED ALONG<br>D, TURN INTO CROMPTON ROAD AND DROP OFF<br>ALICE STREET TURN LEFT INTO UMNGENI ROAD  |
|       |   |  | ID TURN RIGHT INTO N11 TURN INTO LYEL  | TO UMNGENI ROAD AND TURN RIGHT INTO<br>LL STREET TAXI RANK.   |
| 12.9  | FROM LYELL ST<br>INTO R103, PRO<br>TURN LEFT INTO                               | CEED ALONG R103, TURN LEFT INTO N3,<br>D BOOM STREET, LEFT INTO RETIEF STR   | N STREET, TURN LEFT INTO LYELL STREE<br>PROCEED ALONG N3, TURN RIGHT INTO C<br>EET, TURN RIGHT INTO PIETERMARITZ STR | ET, ALONG LYELL STREET, TURN LEFT INTO N11,<br>CHURCH STREET, TURN RIGHT INTO EAST STREET,<br>REET, TURN LEFT INTO BOSHOFF STREET, TURN<br>REET, TURN LEFT INTO PINE STREET TAXI RANK   |
|       | LEFT INTO BOSH  | HOFF STREET, INTO THE CIRCLE, PROCE  |  | ET, TURN RIGHT INTO VICTORIA STREET, TURN<br>Y, PROCEED ALONG N3 FREEWAY, TURN LEFT INTO<br>RN RIGHT INTO LYELL STREET TAXI RANK  |
| 12.10 | 2202DH2202DH0   | 0051110 - LADYSMITH TO WEENEN.   |  |   |
|       | INBOUND.  |  |  |   |
|       | ALONG N11, INT  |  | FT INTO R74, PROCEED ALONG R74, TURN   | ET, ALONG LYELL STREET, TURN LEFT INTO N11,<br>N LEFT INTO ANDRIES PRETORIUS STREET, TURN   |
|       | OUTBOUND.   |  |  |   |
|       |   | EED AND TURN RIGHT INTO R103, PROC   |  | TO ANDRIES PRETORIOUS STREET, TURN RIGHT<br>O LYELL STREET, TURN EIGHT INTO LYELL STREET  |
| 12.11 | 2202DH2202EN1   | 0051257 - LADYSMITH TO ESTCOURT.   |  |   |
|       | INBOUND.  |  |  |   |
|       |   | REET TAXI RANK, TURN LEFT INTO QUEE<br>ET, TURN LEFT INTO ESTCOURT TAXI RA   |  | ET, TURN LEFT INTO R103, PROCEED R103 INTO  |
|       | OUTBOUND.   |  |  |   |
|       |   |  | ORA STREET, TURN LEFT INTO HARDING S<br>EET, AND TURN RIGHT INTO LYELL STREET  | TREET, INTO R103, PROCEED ALONG R103, TURN<br>T.  |

|         |   | <b>transport</b> Department: Transport Province of KwaZulu-Natal  |  | GAZETTE<br>LGKZNG48-2023-MAR<br>REGION: ALL  |  |  |  |
|---------|---|---|--|--|--|--|--|
| 1)      | Application Nur   | nber: APP0151585  | 2)   | Gazette Number: LGKZNG48-2023-MAR  |  |  |  |
| 3)      | Applicant: VSO<br>ID NO. 66011554                               | GAMEDE  | 4)   | Applicant Address:<br>51 DIANTHUS ROAD<br>ACACIAVIILE  |  |  |  |
| 5)      | Existing Licenc<br>ID NO. NOT APF                               | e Holder: NOT APPLICABLE<br>°LICABLE  | 6)   | 3370<br>Existing Licence Holder Address:<br>NOT APPLICABLE   |  |  |  |
| 7)      | Type of applicat  | tion: NEW OPERATING LICENCE   | 8)   | Operating Licence Number: NOTAVAILABLE   |  |  |  |
| ý<br>9) | Vehicle Type: M   | IINIBUS   | 10)  | 1 X 13 (SEATED) + 0 (STANDING)   |  |  |  |
| 11)     | Region: UTHUK   | ELA   |  |  |  |  |  |
| 12.1    | FROM LYELL ST<br>PROCEED ALON<br>STREET, ALONO<br>INTO HIGH STR | IG R616, TURN LEFT INTO R74, TURN LEFT IN<br>3 WEST STREET, TURN LEFT INTO APPROVIEI<br>EET, TURN RIGHT INTO SHAWATT STREET, TI<br>17 INTO R616, PROCEED ALONG R616, TURN | REET, ALONG LYELL S<br>ITO KINGSWAY STREET<br>D TAXI RANK IN BERGVI<br>URN RIGHT INTO SOUT | TREET, TURN LEFT INTO N11, ALONG N11, TURN RIGHT INTO R616,<br>, TURN RIGHT INTO SOUTH STREET, TURN LEFT INTO WEST<br>ILLE OUTBOUND: FROM APPROVED TAXI RANK IN BERGVILLE,<br>H STREET, TURN LEFT INTO KINGSWAY STREET, TURN RIGHT INTO<br>LEFT INTO N11, INTO LYELL STREET, TURN RIGHT INTO LYELL |  |  |  |
| 12.2    | 2100BF2100F510  | 0051118 - LADYSMITH TO NEWCASTLE.   |  |  |  |  |  |
|         | ROAD TURN INT   |   | ED ALONG NEWCASTLE   | LL STREET, TURN LEFT INTO CRAWSHAW ROAD, CRAWSHAW<br>ROAD N11 AND TURN LEFT INTO ATTEN STREET AND TURN INTO  |  |  |  |
|         | OUTBOUND.   |   |  |  |  |  |  |
|         | NEWCASTLE RO  |   | AD N11 TURN RIGHT INT  | ND STREET, TURN RIGHT INTO ATTEN STREET, TURN RIGHT INTO<br>O THOMPSON ROAD ALONG THOMPSON ROAD INTO ILLING ROAD<br>IAW ROAD INTO LYELL STREET TAXI RANK.  |  |  |  |
| 12.3    | 2100BF2202C71   | 0051117 - LADYSMITH TO GREYTOWN.  |  |  |  |  |  |
|         | INBOUND.  |   |  |  |  |  |  |
|         |   |   |  | LL STREET, TURN LEFT INTO N11 AND PROCEED ALONG N11 AND<br>LL STREET, TURN INTO UMHLANGEINI TAXI RANK IN GREYTOWN.   |  |  |  |
|         | OUTBOUND.   |   |  |  |  |  |  |
|         |   |   |  | WUDEN ROAD AND PROCEED ALONG MUDEN ROAD AND TURN<br>AND PROCEED ALONG N11, TURN INTO LYELL STREET TAXI   |  |  |  |
| 12.4    | 2100BF2202DH0   | 0051113 - LADYSMITH TO HARRISMITH.  |  |  |  |  |  |
|         | INBOUND.  |   |  |  |  |  |  |
|         | FROM LYELL ST<br>LYELL STREET<br>INTO PORT ROA                  | TAXI RANK, TURN LEFT INTO QUEEN STREET  | , TURN LEFT INTO LYEL  | O KEATES STREET, TURN RIGHT INTO PORT ROAD, OR FROM<br>LL STREET, TURN RIGHT INTO KING STREET, ALONG KING STREET<br>OAD R103 INTO HARRISMITH ROAD R103, INTO HARRISMITH TAXI   |  |  |  |
|         | OUTBOUND.   |   |  |  |  |  |  |
|         |   | IITH TAXI RANK IN MARCHECHNIA STREET CO<br>DAD R103, INTO PORT ROAD, INTO KING STRE   |  | EET, INTO HARRISMITH STREET ROAD R103, PROCEED ALONG<br>ET, TURN RIGHT INTO LYELL STREET RANK.   |  |  |  |
| 12.5    | FROM LYELL ST   | TO R616 PROCEED ALONG R616 TURN LEFT I  | TREET, TURN LEFT INTO  | D LYELL STREET, TURN LEFT INTO N11 AND PROCEED ALONG N11<br>D R616 PROCEED AND TURN LEFT INTO R74 AND TURN RIGHT   |  |  |  |
|         |   | ON TAXI RANK TURN LEFT INTO R74, TURN F<br>O N11 AND PROCEED ALONG N11 AND TURN   |  | EED ALONG R600 TURN RIGHT INTO R616 TURN LEFT INTO R103<br>NTIL THE TAXI RANK.   |  |  |  |
| 12.6    |   | 0051119 - LADYSMITH TO DUNDEE.  |  |  |  |  |  |
|         | INBOUND.  |   |  |  |  |  |  |
|         | ROAD N11 PRO<br>AND TURN RIGH                                   | CEED ALONG NEWCASTLE ROAD N11 AND TU  | JRN RIGHT INTO R602 F  | LL STREET, TURN INTO CRAWSHAW ROAD INTO NEWCASTLE<br>ROAD ELANDSLAAGTE ALONG R602 ROAD TURN RIGHT INTO R614<br>REET, TURN LEFT INTO SMITH STREET AND PROCEED ALONG   |  |  |  |
|         | OUTBOUND.   |   |  |  |  |  |  |
|         | R68 TURN RIGH<br>NEWCASTLE RC                                   | T INTO KARILANDMAN STREET R68 TURN LE<br>DAD N11 AND PROCEED ALONG NEWCASTLE<br>ND DROP OFF AND TURN RIGHT INTO ALFREI  | FT INTO R614 AND PRO<br>ROAD N11 TURN LEFT   | REET, AND RIGHT INTO VICTORIA STREET R68. VICTORIA STREET<br>CEED ALONG R614 TURN LEFT INTO R602. TURN LEFT INTO<br>INTO THOMPSON ROAD. FROM THOMPSON ROAD TURN INTO<br>.ONG ALFRED STREET AND TURN LEFT INTO CRAWSHAW ROAD  |  |  |  |

|       |   | transport  | GAZETTE   |
|-------|---|--|---|
| Sh    |   | Department:  | LGKZNG48-2023-MAR   |
|       |   | Transport<br>Province of KwaZulu-Natal   | REGION: ALL   |
|       | SAME SAME   | Province of Kwazulu-Natai  |   |
| 12.7  | INBOUND FROM<br>INTO HARRISMI<br>ALONG MAMLOO<br>APPROVED TAX<br>ROAD, PROCEE | TH R103, ALONG HARRISMITH R103 RO/<br>DT STREET INTO PHUTHADITSHABA CO<br>I RANK IN PHUTHADITSHABA, CORNER<br>D ALONG R527 ROAD, INTO MARCKECH | T INTO QUEEN STREET, TURN LEFT INTO DEATE STREET, INTO HARRISMITH ROAD, TURN LEFT<br>AD, INTO R527 PROCEED R527, TURN LEFT INTO MOMLOOT STREET QWAQWA, PROCEED<br>RNER MAMDOI STREET AND MOTEBANG STREET TAXI RANK IN QWAQWA OUTBOUND FROM<br>MAMDOI STREET AND MOTEGANG STREET, INTO MAMPOI STREET, TURN RIGHT INTO R527<br>INIA STREET, INTO HARRISMITH ROAD R103, PROCEED ALONG HARRISMITH R103, INTO PORT<br>REET, TURN RIGHT INTO LYELL STREET TAXI RANK |
| 12.8  | 2202DH21004R1<br>INBOUND:   | 0051120 - LADYSMITH TO DURBAN  |   |
|       | FROM LYELL ST<br>R103 TURN LEF<br>ALONG CROMP<br>AND PROCEED<br>OUTBOUND:     | T INTO N3 AND PROCEED ALONG AND T<br>TON ROAD BACK INTO N3 PROCEED AL<br>AND TURN LEFT INTO OSBORNE STREE                                      |   |
|       |   |  | FIRST AVENUE AND JOIN EPSOME ROAD INTO UMNGENI ROAD AND TURN RIGHT INTO<br>AND TURN RIGHT INTO N11 TURN INTO LYELL STREET TAXI RANK.  |
| 12.9  | FROM LYELL ST<br>INTO R103, PRO<br>TURN LEFT INTO                             | CEED ALONG R103, TURN LEFT INTO N<br>D BOOM STREET, LEFT INTO RETIEF ST  | ZBURG<br>EEN STREET, TURN LEFT INTO LYELL STREET, ALONG LYELL STREET, TURN LEFT INTO N11,<br>3, PROCEED ALONG N3, TURN RIGHT INTO CHURCH STREET, TURN RIGHT INTO EAST STREET,<br>REET, TURN RIGHT INTO PIETERMARITZ STREET, TURN LEFT INTO BOSHOFF STREET, TURN<br>D LANE, TURN LEFT INTO PIETERMARITZ STREET, TURN LEFT INTO PINE STREET TAXI RANK   |
|       | LEFT INTO BOSH  | HOFF STREET, INTO THE CIRCLE, PROC   | RCH STREET, TURN LEFT INTO WEST STREET, TURN RIGHT INTO VICTORIA STREET, TURN<br>SEED ALONG, TURN LEFT INTO N3 FREEWAY, PROCEED ALONG N3 FREEWAY, TURN LEFT INTO<br>D LYELL STREET, ALONG LYELL STREET, TURN RIGHT INTO LYELL STREET TAXI RANK  |
| 12.10 | 2202DH2202DH0   | 0051110 - LADYSMITH TO WEENEN.   |   |
|       | INBOUND.  |  |   |
|       | ALONG N11, INT  |  | EEN STREET, TURN LEFT INTO LYELL STREET, ALONG LYELL STREET, TURN LEFT INTO N11,<br>LEFT INTO R74, PROCEED ALONG R74, TURN LEFT INTO ANDRIES PRETORIUS STREET, TURN<br>STREET TAXI RANK IN WEENEN.  |
|       | OUTBOUND.   |  |   |
|       |   | EED AND TURN RIGHT INTO R103, PRO  | EFT INTO BOSHOFF STREET, TURN LEFT INTO ANDRIES PRETORIOUS STREET, TURN RIGHT<br>ICEED INTO R103, TURN LEFT INTO N11, INTO LYELL STREET, TURN EIGHT INTO LYELL STREET   |
| 12.11 | 2202DH2202EN1   | 0051257 - LADYSMITH TO ESTCOURT.   |   |
|       | INBOUND.  |  |   |
|       |   | REET TAXI RANK, TURN LEFT INTO QUE<br>ET, TURN LEFT INTO ESTCOURT TAXI R   | EEN STREET, TURN LEFT INTO LYELL STREET, TURN LEFT INTO R103, PROCEED R103 INTO<br>ANK.   |
|       | OUTBOUND.   |  |   |
|       |   |  | NDRA STREET, TURN LEFT INTO HARDING STREET, INTO R103, PROCEED ALONG R103, TURN REET, AND TURN RIGHT INTO LYELL STREET.   |

| 2    | Department:<br>Transport<br>Province of KwaZulu-Natal  |  | GAZETTE<br>LGKZNG48-2023-MAR<br>REGION: ALL   |  |  |  |
|------|--|--|---|--|--|--|
| 1)   | Application Number: APP0151586   | 2)   | Gazette Number: LGKZNG48-2023-MAR   |  |  |  |
| 3)   | Applicant: KI MOLOI<br>ID NO. 6803240556085<br>Association: KLIPRIVER TAXI ASSOCIATION   | 4)   | Applicant Address:<br>PO BOX 3890<br>LADYSMITH<br>3370  |  |  |  |
| 5)   | Existing Licence Holder: NOT APPLICABLE<br>ID NO. NOT APPLICABLE   | 6)   | Existing Licence Holder Address:<br>NOT APPLICABLE  |  |  |  |
| 7)   | Type of application: NEW OPERATING LICENCE   | 8)   | Operating Licence Number: NOTAVAILABLE  |  |  |  |
| 9)   | Vehicle Type: MINIBUS  | 10)  | 1 X 15 (SEATED) + 0 (STANDING)  |  |  |  |
| 11)  | Region: UTHUKELA   |  |   |  |  |  |
| 12.1 | 2100BF21001910051115 - LADYSMITH TO BERGVILLE INBOUND:<br>FROM LYELL STREET TAXI RANK, TURN LEFT INTO LYELL STREET,<br>PROCEED ALONG R616, TURN LEFT INTO R74, TURN LEFT INTO KIN<br>STREET, ALONG WEST STREET, TURN LEFT INTO APPROVED TAXI<br>INTO HIGH STREET, TURN RIGHT INTO SHAWATT STREET, TURN RI<br>R74, TURN RIGHT INTO R616, PROCEED ALONG R616, TURN LEFT IN<br>STREET TAXI RANK | IGSWAY STREET<br>RANK IN BERGV<br>IGHT INTO SOUT | , TURN RIGHT INTO SOUTH STREET, TURN LEFT INTO WEST<br>LLE OUTBOUND: FROM APPROVED TAXI RANK IN BERGVILLE,<br>H STREET, TURN LEFT INTO KINGSWAY STREET, TURN RIGHT INTO |  |  |  |
| 12.2 | 2100BF2100F510051118 - LADYSMITH TO NEWCASTLE.   |  |   |  |  |  |
|      | INBOUND.   |  |   |  |  |  |
|      | FROM LYELL STREET TAXI RANK TURN LEFT INTO QUEEN STREET,<br>ROAD TURN INTO NEWCASTLE ROAD INTO N11 AND PROCEED ALC<br>KIRKLAND STREET TURN RIGHT INTO NEWCASTLE RANK INTO TEF  | ONG NEWCASTLE                                    |   |  |  |  |
|      | OUTBOUND.  |  |   |  |  |  |
|      | FROM NEWCASTLE TAXI RANK IN TERMINUS STREET AND TURN LE<br>NEWCASTLE ROAD N11. PROCEED ALONG NEWCASTLE ROAD N11<br>AND DROP AND TURN RIGHT INTO ALFRED STREET AND TURN LEF   | TURN RIGHT INT                                   | O THOMPSON ROAD ALONG THOMPSON ROAD INTO ILLING ROAD  |  |  |  |
| 12.3 | 2100BF2202C710051117 - LADYSMITH TO GREYTOWN.  |  |   |  |  |  |
|      | INBOUND.   |  |   |  |  |  |
|      | FROM LYELL STREET TAXI RANK TURN LEFT INTO QUEEN STREET, TURN INTO LYELL STREET, TURN LEFT INTO N11 AND PROCEED ALONG N11 AND INTO R103 AND TURN LEFT INTO R74 INTO MUDEN ROAD AND TURN RIGHT INTO BELL STREET, TURN INTO UMHLANGEINI TAXI RANK IN GREYTOWN.   |  |   |  |  |  |
|      | OUTBOUND.<br>FROM UMHLANGENI TAXI RANK TURN RIGHT INTO BELL STREET, TURN LEFT INTO MUDEN ROAD AND PROCEED ALONG MUDEN ROAD AND TURN<br>INTO R74 TURN RIGHT INTO R103 PROCEED ALONG R103 AND TURN LEFT INTO N11 AND PROCEED ALONG N11, TURN INTO LYELL STREET TAXI<br>RANK.   |  |   |  |  |  |
| 12.4 | 2100BF2202DH00051113 - LADYSMITH TO HARRISMITH.  |  |   |  |  |  |
|      | INBOUND.   |  |   |  |  |  |
|      | LADYSMITH/EMNAMBITHI TO HARRISMITH<br>FROM LYELL STREET TAXI RANK, TURN LEFT INTO QUEEN STREET<br>LYELL STREET TAXI RANK, TURN LEFT INTO QUEEN STREET, TURN<br>INTO PORT ROAD, INTO HARRISMITH ROAD R103, PROCEED ALONG<br>RANK IN MARCLEECHNIA STREET.  | I LEFT INTO LYEI                                 | L STREET, TURN RIGHT INTO KING STREET, ALONG KING STREET,   |  |  |  |
|      | OUTBOUND.  |  |   |  |  |  |
|      | FROM HARRISMITH TAXI RANK IN MARCHECHNIA STREET CORNER<br>HARRISMITH ROAD R103, INTO PORT ROAD, INTO KING STREET, AL   |  |   |  |  |  |
| 12.5 | 2100BF2202EV10051116 - LADYSMITH/EMNAMBITHI TO WINTERTON<br>FROM LYELL STREET TAXI RANK TURN LEFT INTO QUEEN STREET,<br>TURN RIGHT INTO R616 PROCEED ALONG R616 TURN LEFT INTO W<br>INTO WINTERTON TAXI RANK.  | , TURN LEFT INT                                  | D LYELL STREET, TURN LEFT INTO N11 AND PROCEED ALONG N11  |  |  |  |
|      | OUTBOUND:<br>FROM WINTERTON TAXI RANK TURN LEFT INTO R74, TURN RIGHT I<br>TURN LEFT INTO N11 AND PROCEED ALONG N11 AND TURN INTO L   |  |   |  |  |  |
| 12.6 | 2100BF2207BP10051119 - LADYSMITH TO DUNDEE.  |  |   |  |  |  |
|      | INBOUND.   |  |   |  |  |  |
|      | FROM LYELL STREET TAXI RANK TURN LEFT INTO QUEEN STREET,<br>ROAD N11 PROCEED ALONG NEWCASTLE ROAD N11 AND TURN RIG<br>AND TURN RIGHT INTO R68 KARILANDMAN STREET, TURN LEFT INT<br>SMITH STREET AND TURN LEFT INTO DUNDEE TAXI RANK.   | GHT INTO R602 F                                  | COAD ELANDSLAAGTE ALONG R602 ROAD TURN RIGHT INTO R614  |  |  |  |
|      | OUTBOUND.  |  |   |  |  |  |
|      | FROM DUNDEE TAXI RANK TURN RIGHT INTO SMITH STREET, TURN<br>R68 TURN RIGHT INTO KARILANDMAN STREET R68 TURN LEFT INTO<br>NEWCASTLE ROAD N11 AND PROCEED ALONG NEWCASTLE ROAD<br>ILLING ROAD AND DROP OFF AND TURN RIGHT INTO ALFRED STRE<br>INTO LYELL TAXI RANK.  | O R614 AND PRO<br>N11 TURN LEFT                  | CEED ALONG R614 TURN LEFT INTO R602. TURN LEFT INTO<br>INTO THOMPSON ROAD. FROM THOMPSON ROAD TURN INTO   |  |  |  |

|       |   | transport  | GAZETTE   |
|-------|---|--|---|
| Sh    |   |  | LGKZNG48-2023-MAR   |
|       |   | Transport<br>Province of KwaZulu-Natal   | REGION: ALL   |
|       | straine strain  | Province of Kwazulu-Natai  |   |
| 12.7  | INBOUND FROM<br>INTO HARRISMI<br>ALONG MAMLOO<br>APPROVED TAX<br>ROAD, PROCEE | TH R103, ALONG HARRISMITH R103 ROA<br>DT STREET INTO PHUTHADITSHABA CO<br>I RANK IN PHUTHADITSHABA, CORNER<br>D ALONG R527 ROAD, INTO MARCKECH | I INTO QUEEN STREET, TURN LEFT INTO DEATE STREET, INTO HARRISMITH ROAD, TURN LEFT<br>AD, INTO R527 PROCEED R527, TURN LEFT INTO MOMLOOT STREET QWAQWA, PROCEED<br>RNER MAMDOI STREET AND MOTEBANG STREET TAXI RANK IN QWAQWA OUTBOUND FROM<br>MAMDOI STREET AND MOTEGANG STREET, INTO MAMPOI STREET, TURN RIGHT INTO R527<br>NIA STREET, INTO HARRISMITH ROAD R103, PROCEED ALONG HARRISMITH R103, INTO PORT<br>EET, TURN RIGHT INTO LYELL STREET TAXI RANK |
| 12.8  | 2202DH21004R1<br>INBOUND:   | 0051120 - LADYSMITH TO DURBAN  |   |
|       | FROM LYELL ST<br>R103 TURN LEF<br>ALONG CROMPT<br>AND PROCEED<br>OUTBOUND:    | FINTO N3 AND PROCEED ALONG AND T<br>TON ROAD BACK INTO N3 PROCEED AL<br>AND TURN LEFT INTO OSBORNE STREE                                       |   |
|       |   |  | FIRST AVENUE AND JOIN EPSOME ROAD INTO UMNGENI ROAD AND TURN RIGHT INTO<br>IND TURN RIGHT INTO N11 TURN INTO LYELL STREET TAXI RANK.  |
| 12.9  | FROM LYELL ST<br>INTO R103, PRO<br>TURN LEFT INTO                             | CEED ALONG R103, TURN LEFT INTO N<br>BOOM STREET, LEFT INTO RETIEF ST  | ZBURG<br>EN STREET, TURN LEFT INTO LYELL STREET, ALONG LYELL STREET, TURN LEFT INTO N11,<br>3, PROCEED ALONG N3, TURN RIGHT INTO CHURCH STREET, TURN RIGHT INTO EAST STREET,<br>REET, TURN RIGHT INTO PIETERMARITZ STREET, TURN LEFT INTO BOSHOFF STREET, TURN<br>LANE, TURN LEFT INTO PIETERMARITZ STREET, TURN LEFT INTO PINE STREET TAXI RANK  |
|       | LEFT INTO BOSH  | IOFF STREET, INTO THE CIRCLE, PROC   | RCH STREET, TURN LEFT INTO WEST STREET, TURN RIGHT INTO VICTORIA STREET, TURN<br>BED ALONG, TURN LEFT INTO N3 FREEWAY, PROCEED ALONG N3 FREEWAY, TURN LEFT INTO<br>LYELL STREET, ALONG LYELL STREET, TURN RIGHT INTO LYELL STREET TAXI RANK   |
| 12.10 | 2202DH2202DH0   | 0051110 - LADYSMITH TO WEENEN.   |   |
|       | INBOUND.  |  |   |
|       | ALONG N11, INT  |  | EN STREET, TURN LEFT INTO LYELL STREET, ALONG LYELL STREET, TURN LEFT INTO N11,<br>LEFT INTO R74, PROCEED ALONG R74, TURN LEFT INTO ANDRIES PRETORIUS STREET, TURN<br>TREET TAXI RANK IN WEENEN.  |
|       | OUTBOUND.   |  |   |
|       |   | EED AND TURN RIGHT INTO R103, PRO  | EFT INTO BOSHOFF STREET, TURN LEFT INTO ANDRIES PRETORIOUS STREET, TURN RIGHT<br>CEED INTO R103, TURN LEFT INTO N11, INTO LYELL STREET, TURN EIGHT INTO LYELL STREET  |
| 12.11 | 2202DH2202EN1   | 0051257 - LADYSMITH TO ESTCOURT.   |   |
|       | INBOUND.  |  |   |
|       |   | REET TAXI RANK, TURN LEFT INTO QUE<br>ET, TURN LEFT INTO ESTCOURT TAXI R   | EN STREET, TURN LEFT INTO LYELL STREET, TURN LEFT INTO R103, PROCEED R103 INTO ANK.   |
|       | OUTBOUND.   |  |   |
|       |   |  | NDRA STREET, TURN LEFT INTO HARDING STREET, INTO R103, PROCEED ALONG R103, TURN<br>REET, AND TURN RIGHT INTO LYELL STREET.  |

|      | transport         Department:         Transport         Province of KwaZulu-Natal  |   | GAZETTE<br>LGKZNG48-2023-MAR<br>REGION: ALL   |
|------|--|---|---|
| 1)   | Application Number: APP0151589   | 2)  | Gazette Number: LGKZNG48-2023-MAR   |
| 3)   | Applicant: MS DLADLA<br>ID NO. 8210085906086<br>Association: KLIPRIVER TAXI ASSOCIATION  | 4)  | Applicant Address:<br>P.O. BOX 713<br>LADYSMITH<br>3370   |
| 5)   | Existing Licence Holder: NOT APPLICABLE<br>ID NO. NOT APPLICABLE   | 6)  | Existing Licence Holder Address:<br>NOT APPLICABLE  |
| 7)   | Type of application: NEW OPERATING LICENCE   | 8)  | Operating Licence Number: NOTAVAILABLE  |
| 9)   | Vehicle Type: MINIBUS  | 10)   | 1 X 15 (SEATED) + 0 (STANDING)  |
| 11)  | Region: UTHUKELA   |   |   |
| 12.1 | 2100BF21001910051115 - LADYSMITH TO BERGVILLE INBOUND:<br>FROM LVELL STREET TAXI RANK, TURN LEFT INTO LYELL STREET, AI<br>PROCEED ALONG R616, TURN LEFT INTO AYTA, TURN LEFT INTO KING<br>STREET, ALONG WEST STREET, TURN LEFT INTO APPROVED TAXI R/<br>INTO HIGH STREET, TURN RIGHT INTO SHAWATT STREET, TURN RIG<br>R74, TURN RIGHT INTO R616, PROCEED ALONG R616, TURN LEFT INT<br>STREET TAXI RANK | SWAY STREET<br>ANK IN BERGV<br>HT INTO SOUT | , TURN RIGHT INTO SOUTH STREET, TURN LEFT INTO WEST<br>LLE OUTBOUND: FROM APPROVED TAXI RANK IN BERGVILLE,<br>H STREET, TURN LEFT INTO KINGSWAY STREET, TURN RIGHT INTO |
| 12.2 | 2100BF2100F510051118 - LADYSMITH TO NEWCASTLE.   |   |   |
|      | INBOUND.   |   |   |
|      | FROM LYELL STREET TAXI RANK TURN LEFT INTO QUEEN STREET, T<br>ROAD TURN INTO NEWCASTLE ROAD INTO N11 AND PROCEED ALON<br>KIRKLAND STREET TURN RIGHT INTO NEWCASTLE RANK INTO TERM  | G NEWCASTLE                                 |   |
|      | OUTBOUND.  |   |   |
|      | FROM NEWCASTLE TAXI RANK IN TERMINUS STREET AND TURN LEF<br>NEWCASTLE ROAD N11. PROCEED ALONG NEWCASTLE ROAD N11 TU<br>AND DROP AND TURN RIGHT INTO ALFRED STREET AND TURN LEFT  | JRN RIGHT INT                               | O THOMPSON ROAD ALONG THOMPSON ROAD INTO ILLING ROAD  |
| 12.3 | 2100BF2202C710051117 - LADYSMITH TO GREYTOWN.  |   |   |
|      | INBOUND.   |   |   |
|      | FROM LYELL STREET TAXI RANK TURN LEFT INTO QUEEN STREET, T<br>INTO R103 AND TURN LEFT INTO R74 INTO MUDEN ROAD AND TURN F  |   |   |
|      | OUTBOUND.  |   |   |
|      | FROM UMHLANGENI TAXI RANK TURN RIGHT INTO BELL STREET, TUF<br>INTO R74 TURN RIGHT INTO R103 PROCEED ALONG R103 AND TURN<br>RANK.   | RN LEFT INTO<br>LEFT INTO N11               | MUDEN ROAD AND PROCEED ALONG MUDEN ROAD AND TURN<br>AND PROCEED ALONG N11, TURN INTO LYELL STREET TAXI  |
| 12.4 | 2100BF2202DH00051113 - LADYSMITH TO HARRISMITH.  |   |   |
|      | INBOUND.   |   |   |
|      | LADYSMITH/EMNAMBITHI TO HARRISMITH<br>FROM LYELL STREET TAXI RANK, TURN LEFT INTO QUEEN STREET, T<br>LYELL STREET TAXI RANK, TURN LEFT INTO QUEEN STREET, TURN L<br>INTO PORT ROAD, INTO HARRISMITH ROAD R103, PROCEED ALONG H<br>RANK IN MARCLEECHNIA STREET.   | EFT INTO LYE                                | L STREET, TURN RIGHT INTO KING STREET, ALONG KING STREET,   |
|      | OUTBOUND.  |   |   |
|      | FROM HARRISMITH TAXI RANK IN MARCHECHNIA STREET CORNER, O<br>HARRISMITH ROAD R103, INTO PORT ROAD, INTO KING STREET, ALO   |   |   |
| 12.5 | 2100BF2202EN10051111 - LYELL STREET TO ESTCOURT<br>INBOUND.<br>FROM LYELL STREET TAXI RANK, TURN LEFT INTO QUEEN STREET, 1<br>HARDING STREET, TURN LEFT INTO ESTCOURT TAXI RANK.   | TURN LEFT INT                               | O LYELL STREET, TURN LEFT INTO R103, PROCEED R103 INTO  |
|      | OUTBOUND.<br>FROM ESTCOURT TAXI RANK, TURN LEFT INTO ALEXANDRA STREET,<br>LEFT INTO N11, INTO LYELL STREET, ALONG LYELL STREET, AND TU   |   |   |
| 12.6 | 2100BF2202EV10051116 - LADYSMITH/EMNAMBITHI TO WINTERTON<br>FROM LVELL STREET TAXI RANK TURN LEFT INTO QUEEN STREET, T<br>TURN RIGHT INTO R616 PROCEED ALONG R616 TURN LEFT INTO WIN<br>INTO WINTERTON TAXI RANK.  |   |   |
|      | OUTBOUND:<br>FROM WINTERTON TAXI RANK TURN LEFT INTO R74, TURN RIGHT INT<br>TURN LEFT INTO N11 AND PROCEED ALONG N11 AND TURN INTO LYE   |   |   |

|       |  | <b>transport</b> Department: Transport Province of KwaZulu-Natal  | GAZETTE<br>LGKZNG48-2023-MAR<br>REGION: ALL  |
|-------|--|---|--|
| 12.7  | 2100BF2207BP1  | 0051119 - LADYSMITH TO DUNDEE.  |  |
|       | INBOUND.   |   |  |
|       | ROAD N11 PROC<br>AND TURN RIGH<br>SMITH STREET   | CEED ALONG NEWCASTLE ROAD N11 AND TU  | IREET, TURN INTO LYELL STREET, TURN INTO CRAWSHAW ROAD INTO NEWCASTLE<br>IRN RIGHT INTO R602 ROAD ELANDSLAAGTE ALONG R602 ROAD TURN RIGHT INTO R614<br>FT INTO VICTORIA STREET, TURN LEFT INTO SMITH STREET AND PROCEED ALONG  |
|       | OUTBOUND.  |   |  |
|       | R68 TURN RIGH  | T INTO KARILANDMAN STREET R68 TURN LE<br>DAD N11 AND PROCEED ALONG NEWCASTLE<br>ID DROP OFF AND TURN RIGHT INTO ALFREI  | , TURN INTO SMITH STREET, AND RIGHT INTO VICTORIA STREET R68. VICTORIA STREET<br>FT INTO R614 AND PROCEED ALONG R614 TURN LEFT INTO R602. TURN LEFT INTO<br>ROAD N11 TURN LEFT INTO THOMPSON ROAD. FROM THOMPSON ROAD TURN INTO<br>D STREET PROCEED ALONG ALFRED STREET AND TURN LEFT INTO CRAWSHAW ROAD   |
| 12.8  | INBOUND FROM<br>INTO HARRISMI<br>ALONG MAMLOO<br>APPROVED TAX<br>ROAD, PROCEE                        | TH R103, ALONG HARRISMITH R103 ROAD, IN<br>DT STREET INTO PHUTHADITSHABA CORNEF<br>I RANK IN PHUTHADITSHABA, CORNER MAMI<br>D ALONG R527 ROAD, INTO MARCKECHNIA S   | D QUEEN STREET, TURN LEFT INTO DEATE STREET, INTO HARRISMITH ROAD, TURN LEFT<br>TO R527 PROCEED R527, TURN LEFT INTO MOMLOOT STREET QWAQWA, PROCEED<br>MAMDOI STREET AND MOTEBANG STREET TAXI RANK IN QWAQWA OUTBOUND FROM<br>DOI STREET AND MOTEGANG STREET, INTO MAMPOI STREET, TURN RIGHT INTO R527<br>TREET, INTO HARRISMITH ROAD R103, PROCEED ALONG HARRISMITH R103, INTO PORT<br>TURN RIGHT INTO LYELL STREET TAXI RANK |
| 12.9  | INBOUND:<br>FROM LYELL ST<br>R103 TURN LEF<br>ALONG CROMP<br>AND PROCEED<br>OUTBOUND:<br>FROM OSBORN | T INTO N3 AND PROCEED ALONG AND TURN<br>TON ROAD BACK INTO N3 PROCEED ALONG<br>AND TURN LEFT INTO OSBORNE STREET TA<br>E STREET TAXI RANK TURN LEFT INTO FIRST  | TREET, TURN INTO LYELL STREET, TURN INTO N11 AND INTO R103 AND PROCEED ALONG<br>LEFT INTO PINETOWN OLD MAIN ROAD, TURN INTO CROMPTON ROAD AND DROP OFF<br>V3 INTO OLD DUTCH ROAD TURN INTO ALICE STREET TURN LEFT INTO UMNGENI ROAD<br>VI RANK.<br>AVENUE AND JOIN EPSOME ROAD INTO UMNGENI ROAD AND TURN RIGHT INTO<br>URN RIGHT INTO N11 TURN INTO LYELL STREET TAXI RANK.   |
| 12.10 | 2202DH2100H31<br>FROM LYELL ST<br>INTO R103, PRO<br>TURN LEFT INTO<br>RIGHT INTO CHI<br>OUTBOUND:    | 0051112 - LADYSMITH TO PIETERMARITZBUF<br>REET TAXI RANK, TURN LEFT INTO QUEEN S<br>CEED ALONG R103, TURN LEFT INTO N3, PR<br>D BOOM STREET, LETT INTO RETIEF STREET<br>URCH STREET, TURN RIGHT INTO OTTO LAN |  |
|       | LEFT INTO BOSI   | HOFF STREET, INTO THE CIRCLE, PROCEED   | L STREET, ALONG LYELL STREEWAY, PROCEED ALONG NO FREEWAY, TURN LEFT INTO<br>L STREET, ALONG LYELL STREET, TURN RIGHT INTO LYELL STREET TAXI RANK   |
| 12.11 |  | 00051110 - LADYSMITH TO WEENEN.   |  |
|       | INBOUND.   |   |  |
|       | ALONG N11, INT   |   | TREET, TURN LEFT INTO LYELL STREET, ALONG LYELL STREET, TURN LEFT INTO N11,<br>INTO R74, PROCEED ALONG R74, TURN LEFT INTO ANDRIES PRETORIUS STREET, TURN<br>T TAXI RANK IN WEENEN.  |
|       | OUTBOUND.  |   |  |
|       |  | EED AND TURN RIGHT INTO R103, PROCEED   | NTO BOSHOFF STREET, TURN LEFT INTO ANDRIES PRETORIOUS STREET, TURN RIGHT<br>INTO R103, TURN LEFT INTO N11, INTO LYELL STREET, TURN EIGHT INTO LYELL STREET   |

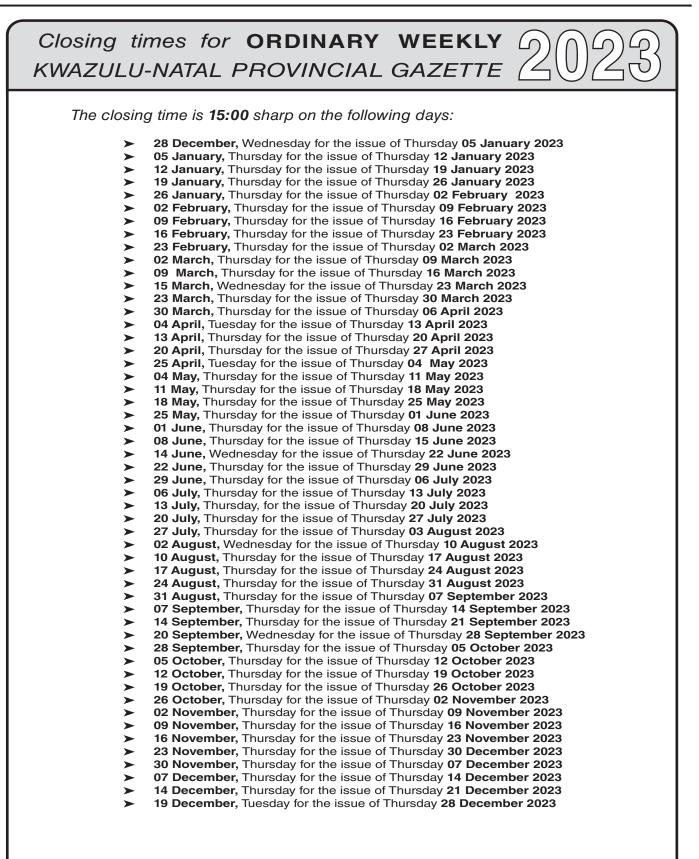
-

|      |   | <b>transport</b> Department: Transport Province of KwaZulu-Natal   |   | GAZETTE<br>LGKZNG48-2023-MAR<br>REGION: ALL  |
|------|---|--|---|--|
|      |   |  |   |  |
| 1)   | ••  | mber: APP0151597   | 2)                                      | Gazette Number: LGKZNG48-2023-MAR  |
| 3)   | Applicant: GT J<br>ID NO. 8510075<br>Association: UN  |  | 4)                                      | Applicant Address:<br>P O BOX 91<br>UMZIMKHULU<br>3297   |
| 5)   | Existing Licence<br>ID NO. NOT APP  | e Holder: NOT APPLICABLE<br>PLICABLE   | 6)                                      | Existing Licence Holder Address:<br>NOT APPLICABLE   |
| 7)   | Type of applica   | tion: NEW OPERATING LICENCE  | 8)                                      | Operating Licence Number: NOTAVAILABLE   |
| 9)   | Vehicle Type: N   |  | 10)                                     | 1 X 15 (SEATED) + 0 (STANDING)   |
| 11)  | Region: HARRY   | ( GWALA  |   |  |
| 12.1 | CLYDESDALE P<br>RIGHT TO RIET<br>TURN LEFT AT   | ROCEED AND PASS IBISI TOWNSHIP PROCEED AND PA  | SS RIETVLE<br>AND PICK-UP<br>D AND TURN | IMKULU TAXI RANK TURN RIGHT JOIN R56 PROCEED AND PASS<br>I SECONDARY SENIOR SECONDARY SCHOOL PROCEED AND TURN<br>2S RETURN BACK AND TURN RIGHT JOIN R56 PROCEED ABND<br>RIGHT JOIN MARCHISON STREET AND CROSS MASGRAVE<br>ND RETURN ON THE SAME ROUTE. |
| 12.2 | PROCEED AND   | 0047056 - FROM UMZIMKULU TAXI RANK TURN RIGHT JO<br>PASS RIETVLEI LOCATION PROCEED AND PASS NGQUI<br>JOIN HOPE STREET TURN RIGHT JOIN DOWER STREET | MARHENI JU                              | DCEED PASS CLYDSDALE J.S.S. PROCEED AND PASS IBISI/ SHIP<br>CTION PROCEED AND TURN RIGHT JOIN R56, PASS WIMPY<br>D TAXI RANK AND RETURN ON THE SAME ROUTE.   |
| 12.3 | 3100LL2100D510047050 - UMZIMKULU TO MATATIELE<br>FROM UMZIMKULU TAXI RANK TURN RIGHT JOIN R56 PASS CLYDESDALE PROCEED AND PASS IBISI TOWNSHIP, RIETVLEI LOCATION PROCEED AND<br>TURN RIGHT JOIN R56 PASS WIMPY, PROCEED JOIN HOPE STREET PROCEED AND TURN LEFT JOIN R56 PASS CEDAVILLE PROCEED AND TURN RIGHT<br>JOIN MARKET STREET TO MATATIELE TAXI RANK AND RETURN ON THE SAME ROUTE.  |  |   |  |
| 12.4 | UMZIMKHULU T<br>N3 PASS CAMP<br>ROAD PROCEE   | ERDOWN PASS MARIAN HILL TOLL PLAZA PROCEED AN  | D TURN LEF                              | IOND PROCEED AND TURN RIGHT JOIN UMLAAS ROAD AND JOIN<br>T TO M1 RICHMOND ROAD OFF RAMP TURN LEFT TO RICHMOND<br>RIGHT TO CROMPTON ROAD TURN LEFT TO M13 PROCEED AND<br>D AND TURN TO DURBAN THEATRE LANE TAXI RANK.                                   |
|      | JOIN N3 TAKE N  | 113 OFF RAMP PROCEED ON M13 TURN LEFT TO M31 OL<br>DIN N3 PROCEED TURN RIGHT TO BEREA ROAD JOIN WE   | D MAIN ROA                              | R56 PASS IXOPO,PASS RICHMOND TURN RIGHT TO UMLAAS ROAD<br>ID (DROP OFF PROCEED AND TURN RIGHT TO CROMPTON TURN<br>AND TURN LEFT TO BROOK ROAD AND TURN RIGHT TO DURBAN   |
|      | RETURN ROUTI<br>MARIAN HILL,P/<br>UMZIMKHULU T  | ASS CAMPER DOWN TURN LEFT TO UMLAAS ROAD TUR   | TURN LEFT<br>N LEFT TO R                | TO RUSSELL STREET TURN LEFT TO PINE STREET JOIN N3 PASS<br>56 PASS RICHMOND PASS IXOPO PROCEED TURN RIGHT TO   |
| 12.5 | 3100LL3100LI10  | 047063 - UMZIMKULU - UMTATA  |   |  |
|      | RIETVLEI LOCA<br>THERE ARE DR   | TION AND HOSPITAL PROCEED AND TURN LEFT JOIN N2  | 2 PASS MT. A<br>ED PASS NO              | N PROCEED AND PASS IBISI LOCATION PROCEED AND PASS<br>VYLIFF PASS MT. FRERE. THERE ARE DROP OFFS, PASS QUMBU.<br>RTH CREST CROSS UMTATA BRIDGE PROCEED AND TURN RIGHT.<br>JTE.   |
| 12.6 | 3100LL3100LL00  | 0047956 - UMZIMKULU - RIETVLEI   |   |  |
|      | FROM UMZIMKHULU TAXI RANK TURN RIGHT JOIN R56 PROCEED AND PASS CLYDESDALE PASS MABHOLIDI BRANCH AND THERE ARE DROP-OFFS &<br>PICK-UPS PASS STRAL HOEK BRANCH (DROP-OFF & PICK-UPS) PROCESS TO DUZE & S. DAMOYI THERE ARE (DROP-OFFS & PICK-UPS) PROCESS TO<br>KWAZULU AND SLOVAS (DROP-OFFS & PICK-UPS) PROCESS TO DUZE & S. DAMOYI THERE ARE (DROP-OFFS & PICK-UPS) PROCEED AND CROSS<br>MATUGULU BRIDGE, TO MLOZANA (DROP-OFFS & PICK-UPS) PROCEED AND CROSS IBISI LOCATION TO ESIMPINTSHWENI & ESIHLAHLENI (DROP-OFFS<br>& PICK-UPS) PROCEED & CROSS ELUCINGWENI BRIDGE TO KOKSHILL STOP (DROP-OFF & PICKUPS) PROCEED TO KWANKOSI STOP (DROP-OFF &<br>PICKUPS) PROCEED TO KWANKOSI STOP (DROP-OFFS & PICK-UPS) PROCESS & PASS GRAVE YARD TO PHOLAPAKI & MAHOBE BRANCH (DROP-OFFS<br>& PICK-UPS) PROCESS AND PASS KWANOBILA SCHOOL & RIETVLEI J.S.S. PROCEED AND CROSS DONKERHOEK BRIDGE & PASS BRIDGE PASS<br>ERHAWUKA BRANCH TURN RIGHT TAXI RANK AND RETURN ON THE SAME ROUTE. |  |   |  |
| 12.7 | HOPEWELL BRA  |  |   | CEED AND PASS CARISBROOK STATION PROCEED AND PASS AND<br>SCHOOL PROCEED AND PASS KFC AND TURN RIGHT TO IXOPO   |

|      | <b>transport</b> Department:         Transport         Province of KwaZulu-Natal  |             | <b>GAZETTE</b><br>LGKZNG48-2023-MAR<br>REGION: ALL               |  |  |
|------|---|-------------|--|--|--|
| 1)   | Application Number: APP0151599  | 2)          | Gazette Number: LGKZNG48-2023-MAR                                |  |  |
| 3)   | Applicant: AF MAJOZI<br>ID NO. 6506225322080<br>Association: INKANYEZI TAXI ASSOCIATION   | 4)          | Applicant Address:<br>P O BOX 574<br>MSUBUZE<br>PIETERMARITZBURG |  |  |
|      |   |             | 3231   |  |  |
| 5)   | Existing Licence Holder: NOT APPLICABLE<br>ID NO. NOT APPLICABLE  | 6)          | Existing Licence Holder Address:<br>NOT APPLICABLE               |  |  |
| 7)   | Type of application: NEW OPERATING LICENCE  | 8)          | Operating Licence Number: NOTAVAILABLE                           |  |  |
| 9)   | Vehicle Type: MINIBUS   | 10)         | 1 X 15 (SEATED) + 0 (STANDING)                                   |  |  |
| 11)  | Region: UMGUNGUNDLOVU   |             |  |  |  |
| 12.1 | 22068T22068T00053223 - INKANYEZI TO PIETERMARITZBURG (VIA DI  | URBAN ROAD) |  |  |  |
|      | ROUTE 1<br>INBOUND: FROM INKANYEZI TERMINUS - P566 OFF MSUNDUZI (KPX0065) VIA P566 TO END TO P566, RETURN P566, UNNAMED ROAD TO ASIZENZELE<br>SCHOOL, RETURN P566, P477- N3 OR P1-5, CB DOWNES, MARKET, N3-DURBAN, COMMERCIAL, LONGMARKET, RETIEF, BERG.<br>TO : BERG STREET RANK NO.3: PATON TO JAMES (KPX0065)<br>OUTBOUND (RETURN) FROM (ORIGIN): BERG STREET RANK NO.3 - PATON TO JAMES (KPX0065) VIA BERG, EAST, CHURCH, GUMTREE, WILLOW,<br>FITZSIMMONDS, OHRTMANN, N3, P477, P566 TO INKANYEZI TERMINUS- P566 OFF MSUNDUNZI (KX0065) |             |  |  |  |

This gazette is also available free online at www.gpwonline.co.za

|      | <b>transport</b> Department:         Transport         Province of KwaZulu-Natal  |     | GAZETTE<br>LGKZNG48-2023-MAR<br>REGION: ALL                |  |
|------|---|-----|--|--|
| 1)   | Application Number: APP0151603  | 2)  | Gazette Number: LGKZNG48-2023-MAR                          |  |
| 3)   | Applicant: AF MAJOZI<br>ID NO. 6506225322080<br>Association: INKANYEZI TAXI ASSOCIATION   | 4)  | Applicant Address:<br>P O BOX 574<br>MSUBUZE               |  |
| 5)   | Existing Licence Holder: NOT APPLICABLE<br>ID NO. NOT APPLICABLE  | 6)  | 3231<br>Existing Licence Holder Address:<br>NOT APPLICABLE |  |
| 7)   | Type of application: NEW OPERATING LICENCE  | 8)  | Operating Licence Number: NOTAVAILABLE                     |  |
| 9)   | Vehicle Type: MINIBUS   | 10) | 1 X 15 (SEATED) + 0 (STANDING)                             |  |
| 11)  | Region: UMGUNGUNDLOVU   |     |  |  |
| 12.1 | 22068T22068T20053223 - INKANYEZI TO PIETERMARITZBURG (VIA DURBAN ROAD)<br>ROUTE 1<br>INBOUND: FROM INKANYEZI TERMINUS - P566 OFF MSUNDUZI (KPX0065) VIA P566 TO END TO P566, RETURN P566, UNNAMED ROAD TO ASIZENZELE<br>SCHOOL, RETURN P566, P477- N3 OR P1-5, CB DOWNES, MARKET, N3-DURBAN, COMMERCIAL, LONGMARKET, RETIEF, BERG.<br>TO : BERG STREET RANK NO.3: PATON TO JAMES (KPX0065)<br>OUTBOUND (RETURN) FROM (ORIGIN): BERG STREET RANK NO.3 - PATON TO JAMES (KPX0065) VIA BERG, EAST, CHURCH, GUMTREE, WILLOW,<br>FITZSIMMONDS, OHRTMANN, N3, P477, P566 TO INKANYEZI TERMINUS- P566 OFF MSUNDUNZI (KX0065) |     |  |  |



Printed by and obtainable from the Government Printer, Bosman Street, Private Bag X85, Pretoria, 0001. Contact Centre Tel: 012-748 6200. eMail: info.egazette@gpw.gov.za Publications: Tel: (012) 748 6053, 748 6061, 748 6065