

KwaZulu-Natal Province KwaZulu-Natal Provinsie

Isifundazwe saKwaZulu-Natali

# Provincial Gazette • Provinsiale Koerant • Igazethi Yesifundazwe


(Registered at the post office as a newspaper) • (As 'n nuusblad by die poskantoor geregistreer) (Irejistiwee njengephephandaba eposihhovisi)

Vol: 17

PIETERMARITZBURG 6 APRIL 2023 6 APRIL 2023

No: 2526

Part 1 of 2



## **IMPORTANT NOTICE:**

THE GOVERNMENT PRINTING WORKS WILL NOT BE HELD RESPONSIBLE FOR ANY ERRORS THAT MIGHT OCCUR DUE TO THE SUBMISSION OF INCOMPLETE / INCORRECT / ILLEGIBLE COPY.

NO FUTURE QUERIES WILL BE HANDLED IN CONNECTION WITH THE ABOVE.

### Contents

No.		zette No.	Page No.
	MUNICIPAL NOTICES • MUNISIPALE KENNISGEWINGS		
240	Local Government Municipal Property Rates Act (6/2004): Richmond Municipality: Public notice calling for inspection of Supplementary Valuation Roll and lodging of any objections	2526	3
241	Local Government: Municipal Systems Act 32 of 2000: Msunduzi Municipality: Notice of intention to expropriate properties	2526	4
	<b>PROVINCIAL NOTICES • PROVINSIALE KENNISGEWINGS</b>		
451	KwaZulu-Natal Gaming and Betting Act, 2010 (Act No. 08 of 2010): Notice of applications received in terms of Section 43A	2526	6
451	KwaZulu-Natal Dobbelary en Weddery, 2010 (Wet No. 08 van 2010): Kennisgewing van aansoeke ontvang in terme van Artikel 43A	2526	7
452	Road Carrier Permits: KwaZulu-Natal	2526	9

MUNICIPAL NOTICES • MUNISIPALE KENNISGEWINGS MUNICIPAL NOTICE 240 OF 2023



# Richmond Municipality PUBLIC NOTICE CALLING FOR INSPECTION OF SUPPLEMENTARY VALUATION ROLL AND LODGING OF ANY OBJECTIONS

NOTICE IS HEREBY GIVEN IN TERMS OF SECTION 49(1)(a)(i) READ TOGETHER WITH SECTION 78 (1) AND (2) OF THE LOCAL GOVERNMENT MUNICIPAL PROPERTY RATES ACT, ACT 6 OF 2004, HEREINAFTER REFERRED TO AS THE "ACT", THAT THE VALUATION ROLL FOR THE FINANCIAL YEAR **01 JULY 2022 TO 30 JUNE 2023** IS OPEN FOR PUBLIC INSPECTION AT THE OFFICE OF THE FINANCIAL SERVICES DEPARTMENT, 57 SHEPSTONE STREET, RICHMOND DURING OFFICE HOURS 08:00 TO 16:00, MONDAY TO FRIDAY FROM 06 MARCH 2023 TO 08 MAY 2023, IN ADDITION THE SUPPLEMENTARY VALUATION ROLL CAN BE VIEWED ON THE MUNICIPAL WEBSITE: WWW.RICHMOND.GOV.ZA

AN INVITATION IS HEREBY MADE IN TERMS OF SECTION 49(1)(a)(i) OF THE ACT WHICH INVITES ANY OWNER OF PROPERTY OR OTHER PERSON WHO SO DESIRES TO LODGE AN OBJECTION WITH THE MUNICIPAL MANAGER IN RESPECT OF ANY MATTER REFLECTED IN, OR OMMITTED FROM, THE VALUATION ROLL WITHIN THE ABOVE MENTIONED PERIOD.

ATTENTION IS SPECIFICALLY DRAWN TO THE FACT THAT IN TERMS OF SECTION 50(2) OF THE ACT, AN OBJECTION MUST BE LODGED IN RELATION TO A SPECIFIC INDIVIDUAL PROPERTY AND NOT JUST AGAINST THE VALUATION ROLL AS SUCH.

THE FORM FOR LODGING OF OBJECTIONS IS OBTAINABLE FROM THE FINANCE DEPARTMENT, 57 SHEPSTONE STREET, RICHMOND OR ON THE MUNICIPAL WEBSITE AT THE ADDRESS AS ABOVE.

THE COMPLETED FORMS MUST BE RETURNED TO THE MUNICIPAL MANAGER BY NO LATER THAN MONDAY, 08 MAY 2023.

FOR ENQUIRIES PLEASE CONTACT THE DEBTORS DEPARTMENT ON 033 212 2155.

B E MSWANE MUNICIPAL MANAGER P/Bag 1028, Richmond, 3780 And

PIETERMARITZBURG

### **MUNICIPAL NOTICE 241 OF 2023**

# THE MSUNDUZI MUNICIPALITY

### GREATER EDENDALE & VULINDLELA DEVELOPMENT INITIATIVE ("GEVDI") NOTICE OF INTENTION TO EXPROPRIATE PROPERTIES

TAKE NOTICE that the Msunduzi Municipality ("The Municipality") has, in terms of Section 60(1)(a) of the Local Govermment. Municipal Systems Act 32 of 2000, resolved to expropriate the immovable properties listed below in terms of Section 9(3)(a) of the Housing Act (Act No. 107 of 1997) and section 7(5) of the Expropriation Act (Act No.63 of 1965) read with Section 25(2) of the Constitution of the Republic of South Africa 1996.

T0: the parties described in the schedule below as "Owners" and which shall include any executor in the estate of a deceased owner, any trustee or liquidator in the insolvent stale of an owner, or if the owner of that property is under legal disability his/her legal representative and includes all or any other authorized representative of the owner including but not limited to any Land Title Adjustment Commissioners appointed in terms of the Land Titles Adjustment Act No.111 of 1993.

AND TO: All other persons claiming any right to or interest in the properties described in the schedule below whether by registration or otherwise and particularly any lessee, buyer or builder contemplated in terms of Section 9 (1)(d) of the Act (Act No R3 of 1975).

The Municipality deems it prudent to achieve by means of expropriation, in the interest of efficient administration, and to address urgent short term housing and infrastructure needs in the Edendale complex.

Any inconvenience or anxiety that the expropriation procedure may cause is sincerely regretted and accordingly, every effort will be made to assist you with any problems or queries you may have. However before the Municipality proceeds any further you are:

a) Hereby given notice of the intention of the Municipality to expropriate, in terms of Section 9(3)(a) of the Housing Act (Act No. 107 of 1997) (subject to the approval of the MEC: Human Settlements and Public Works) the properties listed below, and

b) Invited to submit by 08 May 2023 a written statement detailing any objections you may have to the proposed expropriation.

If your name appears on the list below or you know of the whereabouts of anyone in the schedule listed below, you have thirty (30) calendar days from the date of this notice to record any comment / objection to the proposed expropriation by lodging a written statement to the Office of The Municipal Manager at 333 Church Street, Pietermaritzburg on or before **08 May 2023**.

### Greater Edendale & Vulindlela Development Initiative ("Gevdi") ISAZISO SENHLOSO SOKUDLIWA KOMHLABA

SIYANAZISWA: ukuthi uMasipala waseMsunduzi ("uMasipala") ngokweSigaba 60(1)(a) soHulumeni Basekhaya: Umthetho Weznihleio Zomasipala, 32 ka-2000, usungume ukuthatha umhlaba obalwe ngezansi ngokweSigaba 9(3)(a) soMthetho wezzindlu (Act). No. 107 ka-1997 kanye nesigaba sesi-7(5) soMthetho Wokudliwa Kwempahla (uMthetho No.63 ka-1965) ofundeka kanye neSigaba 25(2) soMthethosisekelo weRiphabhulikhi yaseNingizimu Afrika ka-1996. KUBIZWA: abantu abachazwe ohlelweni olungezansi ngokuthi "Abanikazi" futhi noma yimuphi umntu ogunyeziwe ukuba azuze efeni lomnikazi oshonile, noma yimuphi umphathiswa noma umdayisi esikhathini sokungabi nezimaii somnikazi, noma uma umnikazi walowomhlaba ehlala ngaphansi kwesimo sokukhubazeka, ummeleli wakhe osemthethweni noma yimuphi omunye ummeleli ogunyaziwe womnikazi womhlaba, kanye kunoma yibaphi oKhomishana boku.Lungiwa kwamaThayitela oMhlaba abaqokwe ngokoMthetho Wokulungiswa Kwezakhiwo Zomhlaba

KUPHINDE KUBIZWE: Bonke abanye abantu abathi banelungelo noma abathintekayo kulemihlaba echazwe ohlelweni olungezansi noma ngokubhalisa noma ngenye indlela futhi ikakhulukazi noma yimuphi umqashi, umthengi noma umakhi ohlongozwe ngokweSigaba 9 (1)(d) soMthetho (uMthetho No. 63 ka-1975).

UMasipala ukubona kuwubuhlakani ukuzuza ngokudliwa komhlaba, ngenhloso yokuphatha ngendlela efanele, kanye nokubhekana nezidingo zentuthuko eziphuthumayo endaweni yase-Edendale.

Sithanda ukudlulise ukuxolisa ngokuphazamiseka noma ukukhathazeka okungadalwa yinqubo yokudliwa komhlaba futhi ngenxa yalokho, kuyokwenziwa yonke imizamo ukukusiza kunoma yiziphi izinkinga noma imibuzo ongase ube nayo. Kodwa-ke ngaphambi kokuthi uMasipala aqhubeke, sicela:

a) Ukuninikeza isaziso senhloso kaMasipala yokuthatha umhlaba, ngokweSigaba 9(3)(a) soMthetho wezeZindlu (uMthetho No. 107 ka 1997) (kuncike ekugunyazweni kuka-MEC: wezeMisebenzi yoMphakathi nokuHlaliswa kwaBantu) izakhiwo ezibalwe ngezansi, Kanye

b) Nesimemo ukuba ulethe isitatimende ngomhla zingama- 08 uNhlaba wezi-2023 (08 May 2023) esichaza noma vikuphi ukuphikisa okungenzeka ube nakho mavelana nokudliwa komhlaba okuhlongozwayo.

Uma igama lakho livela ngezansi noma unolwazi lomuntu obhalwe ngezansi, unezinsuku ezingamashumi amathathu (30) zekhalenda kusukela ngosuku lwalesi saziso ukusazisa noma yikuphi ukuphawula / ukuphikisa ekuthathweni komhlaba okuhlongozwayo ngokufaka isitatimende esibhaliwe eHhovisi leMenenja kaMasipala ku333 Church Street, Pietemaritzburg. Usuku lokugcina wokwenza lokhu umhlaka **08 uNhlaba wezi-2023 (08 May 2023)**.

### ANNEXURE A

NO.	PROPERTY DESCRIPTION	PROPERTY OWNER	COMPENSATION
1	ERF 3 EDENDALE	Molefe Theodora Elizabeth Mafumo Nomakha Rejoice	R1 437 000,00
2	ERF 357 EDENDALE	Parirenyatwa Salome S'bongile	R721 580,00
3	PORTION 1 OF ERF 317 EDENDALE	Kuboni Anton	R260 150,00
4	PORTION 7 OF ERF 317 EDENDALE	Zondi Benjamin Bambula	R326 300,00

NO.	PROPERTY DESCRIPTION	PROPERTY OWNER	COMPENSATION
5	PORTION 8 OF ERF 317 EDENDALE	Forsyth Lawrence Forbes-Administrator	R379 850,00
6	PORTION 10 OF ERF 15 EDENDALE	Majola Joseph B-E	R139 400,00
7	PORTION 13 OF ERF 15 EDENDALE	Msomi Simphiwe Osmond	R348 476,00
8	PORTION 446 OF THE FARM WILGEFONTEIN NO.869	Ngcobo Buyisile Alice	R152 000,00
9	PORTION 448 OF THE FARM WILGEFONTEIN NO.869	Ngcobo Khumbulani Nelson	R152 000,00
10	PORTION 450 OF THE FARM WILGEFONTEIN NO.869	Nkandi Wilson Mboniswa	R131 000,00
11	PORTION 451 OF THE FARM WILGEFONTEIN NO.869	Mahlaba Botsotso Sibusiso Emmanuel	R131 000,00
12	PORTION 452 OF THE FARM WILGEFONTEIN NO.869	Miya Elphas Gideon Ndabazipheli Kuzwayo Mfundo Emmanuel	R131 000,00
13	PORTION 454 OF THE FARM WILGEFONTEIN NO.869	Shabalala Jane Busisiwe	R152 000,00
14	PORTION 455 OF THE FARM WILGEFONTEIN NO.869	Miya Elphas Gideon Ndabazipheli Kuzwayo Mfundo Emmanuel	R162 500,00
15	PORTION 456 OF THE FARM WILGEFONTEIN NO.869	Miya Elphas Gideon Ndabazipheli Kuzwayo Mfundo Emmanuel	R141 500,00
16	REM OF ERF 8 EDENDALE	Bhengu Brenda Makhosazana Ngubo Tembi Janet Bhengu Fiki Adeline	R326 300,00
17	REM OF ERF 6 EDENDALE	Mazeka Sicelo Dlamini Zondekile Kunene Njabulo Maria Ndawo Junerose Thandeka Mbalenhle Sithole Sizakele Annatolia Dlamini Beauty Goba Toli Ennestina Ngoobo Dorothy Nompumelelo Ntombela Tolakele Catherina Kuzwayo Zamile Beauty Dlamini Siboniseni Braveman Dlamini Siboniseni Braveman Dlamini Siboniseni Braveman Dlomo Bambanani Sibisi Nkululeko Mkhize Qedabantu Robert Ngoobo Ntombifuthi Sharon Nyembe Tshengisile Rosemary Nyembe Linda Makhattini Ntombizini Marita Ngubane Jotham Mhiongo Lephina Buthelezi Mkhombisenu Shangase Sizakele Patricia	R612 400,00
18	REM OF PORTION 3 OF ERF 8 EDENDALE	Ngubane Michael	R331 550,00
19	REM OF PORTION 11 OF ERF 317 EDENDALE	Kunene Christopher Sipho	R105 600,00
20	PORTION 447 OF THE FARM WILGEFONTEIN NO.869	Ngcobo Sibusaphi Christopher	R141 500,00
21	PORTION 2 OF ERF 13 EDENDALE	Mngomezulu Ernest Sipho	R715 400,00
22	ERF 123 EDENDALE	Njapha Selby Seluleko	R56 100,00
23	PORTION 91 OF ERF 233 EDENDALEE	Mathebula Bekezela Ability	R119 408,00
24	RF 362 PLESSISLAER	Rattipaul (Mchunu)	R792 392,50
25	REM OF PORTION 3 OF ERF 15 EDENDALE	Mini Boyi Lawrence Ndaba Majorie Thembani Ndaba Crystal Pearl Dlomo Nomthandazo Rose Dlomo Thembinkosi	R315 800,00
26	ERF 45 SLANGSPRUIT	Gwaza Solomon Masondo	R1 275 000,00
27	PROPOSED PORTION OF ERF 46 SLANGSPRUIT	Gwaza Solomon Masondo	R1 675 000,00
28	PORTION 25 OF ERF 15 EDENDALE	Margarett Mkhize	R147 250,00
	UNICPAL MANAGER Duzi local municipality		

This gazette is also available free online at www.gpwonline.co.za

#### e msunduzi municipal GREATER EDENDALE & VULINDLELA DEVELOP MENT INITIATIVE ("GEVDI" **NOTICE OF INTENTION TO EXPROPRIATE PROPERTIES** PIETERMARITZBURG TAKE NOTICE that the Msunduzi Municipality ("The Municipality") has, in terms of Section 60(1)(a) of NO PROPERTY DESCRIPTION PROPERTY OWN COMPENSATION the Local Government: Municipal Systems Act 32 of 2000, resolved to expropriate the immovable prop-Portion 4 of Erf 14 Edendale R204,080.00 erties listed below in terms of Section 9(3)(a) of the Housing Act (Act No. 107 of 1997) and section 7(5) 12 Ngubo Cedric Thulani of the Expropriation Act (Act No.63 of 1965) read with Section 25(2) of the Constitution of the Republic of 13 Portion 6 of Frf 14 Edendale Sefatsa Johan Mokhomanyane B206 285 00 South Africa 1996 R207,650.00 14 Portion 7 of Erf 14 Edendale Zuma Prizah Bongekile TO: the parties described in the schedule below as "Owners" and which shall include any executor in Kunene Nhlanhla Phillip 15 Portion 8 of Erf 14 Edendale R208,700.00 the estate of a deceased owner, any trustee or liquidator in the insolvent stale of an owner, or if the 16 owner of that property is under legal disability his/her legal representative and includes all or any other Portion 10 of Erf 14 Edendale Hleza Joseph R210.800.00 authorized representative of the owner including but not limited to any Land Title Adjustment Commis-17 Portion 13 of Erf 14 Edendale Dlamini Margaret & Dlamini Ernest R215,000.00 oners appointed in terms of the Land Titles Adjustment Act No.111 of 1993. 18 Portion 16 of Erf 14 Edendale Ngcobo Bangubukosi R217.835.00 AND TO: All other persons claiming any right to or interest in the properties described in the schedule below whether by registration or otherwise and particularly any lessee, buyer or builder contemplated in 19 Portion 17 of Erf 14 Edendale Nacobo Banaubukosi B219.200.00 terms of Section 9 (1)(d) of the Act (Act No 63 of 1975) 20 Portion 18 of Erf 14 Edendale Ngcobo Bangubukosi R216,050.00 The Municipality deems it prudent to achieve by means of expropriation, in the interest of efficient 21 Rem Portion 5 of Erf 15 Edendale Xaba Stephen Albert R1.297.500.00 administration, and to address urgent short term housing and infrastructure needs in the Edendale 22 Portion 15 of Erf 15 Edendale Mtshali Malumbela R196,100.00 complex. Any inconvenience or anxiety that the expropriation procedure may cause is sincerely regretted and ac-23 Portion 18 of Erf 15 Edendale Nxumalo Thomas R278.000.00 cordingly, every effort will be made to assist you with any problems or queries you may have. However 24 Portion 40 of Erf 15 Edendale Mpanza Singiphile R234,950.00 before the Municipality proceeds any further you are: Mlaba Phineas Portion 75 of Erf 15 Edendale R135,200.00 25 a) Hereby given notice of the intention of the Municipality to expropriate, in terms of Section 9(3)(a) of the Housing Act (Act No. 107 of 1997) (subject to the approval of the MEC: Human Settlements 26 Portion 79 of Frf 15 Edendale Shandu Bekuvise Theophilus B125 750 00 and Public Works) the properties listed below and 27 b) Invited to submit by 08 May 2023 a written statement detailing any objections you may have to the proposed expropriation 28 If your name appears on the list below or you know of the whereabouts of anyone in the schedule listed 29 below, you have thirty (30) calendar days from the date of this notice to record any comment / objection to the proposed expropriation by lodging a written statement to the Office of The Municipal Manager at 30 333 Church Street, Pietermaritzburg on or before 08 May 2023. 31 Greater Edendale & Vulindlela Development Initiative ("Gevdi") 32 ISAZISO SENHLOSO SOKUDLIWA KOMHLABA 33 SIYANAZISWA: ukuthi uMasipala waseMsunduzi ("uMasipala") ngokweSigaba 60(1)(a) soHulumeni 34 Basekhava: Umthetho Wezinhlelo Zomasipala, 32 ka-2000, usunqume ukuthatha umhlaba obalwe ngezansi ngokweSigaba 9(3)(a) soMthetho wezezindlu (Act). No. 107 ka-1997) kanye nesigaba sesi-35 7(5) soMthetho Wokudliwa Kwempahla (uMthetho No.63 ka-1965) ofundeka kanye neSigaba 25(2) soMthethosisekelo weRiphabhulikhi yaseNingizimu Afrika ka-1996. 36 37 KUBIZWA: abantu abachazwe ohlelweni olungezansi ngokuthi "Abanikazi" futhi noma yimuphi umuntu ogunyeziwe ukuba azuze efeni lomnikazi oshonile, noma yimuphi umphathiswa noma umdayisi es-38 ikhathini sokungabi nezimali somnikazi, noma uma umnikazi walowomhlaba ehlala ngaphansi kwes-39 imo sokukhubazeka, ummeleli wakhe osemthethweni noma yimuphi omunye ummeleli ogunyaziwe 40 womnikazi womhlaba, kanye kunoma yibaphi oKhomishana bokuLungiswa kwamaThayitela oMhlaba 41 abagokwe ngokoMthetho Wokulungiswa Kwezakhiwo Zomhlaba onguNombolo 111 ka-1993. KUPHINDE KUBIZWE: Bonke abanye abantu abathi banelungelo noma abathintekayo kulemihlaba 42 echazwe ohlelweni olungezansi noma ngokubhalisa noma ngenye indlela futhi ikakhulukazi noma yimuphi umqashi, umthengi noma umakhi ohlongozwe ngokweSigaba 9 (1)(d) soMthetho (uMthetho No. 43 63 ka-1975) UMasipala ukubona kuwubuhlakani ukuzuza ngokudliwa komhlaba, ngenhloso yokuphatha ngendlela 44 efanele, kanye nokubhekana nezidingo zentuthuko eziphuthumayoʻendaweni yase-Edendale. Sithanda ukudlulise ukuxolisa ngokuphazamiseka noma ukukhathazeka okungadalwa yinqubo yokudliwa komhlaba futhi ngenxa yalokho, kuyokwenziwa yonke imizamo ukukusiza kunoma yiziphi izinkinga 45 noma imibuzo ongase ube navo. Kodwa-ke ngaphambi kokuthi uMasipala aghubeke, sicela: a) Ukuninikeza isaziso senhloso kaMasipala yokuthatha umhlaba, ngokweSigaba 9(3)(a) soMthetho 46 wezeZindlu (uMthetho No. 107 ka 1997) (kuncike ekugunyazweni kuka-MEC: wezeMisebenzi yoMphakathi nokuHlaliswa kwaBantu) izakhiwo ezibalwe ngezansi, Kanye 47 b) Nesimemo ukuba ulethe isitatimende ngomhla zingama- 08 uNhlaba wezi-2023 (08 May 2023) esichaza noma yikuphi ukuphikisa okungenzeka ube nakho mayelana nokudliwa komhlaba okuhlon-48 49 gozwayo

Uma igama lakho livela ngezansi noma unolwazi lomuntu obhalwe ngezansi, unezinsuku ezingamashumi amathathu (30) zekhalenda kusukela ngosuku lwalesi saziso ukusazisa noma yikuphi ukuphawula / ukuphikisa ekuthathweni komhlaba okuhlongozwayo ngokufaka isitatimende esibhaliwe eHhovisi leMenenja kaMasipala ku333 Church Street, Pietemaritzburg. Usuku lokugcina wokwenza lokhu umhlaka 08 uNhlaba wezi-2023 (08 May 2023).

### ANNEXURE A

NO	PROPERTY DESCRIPTION	PROPERTY OWNER	COMPENSATION
1	Erf 239 Edendale R2 900 000 ,00 40% of valuation due to land- owners	Mtimkulu Boy Rhonnie Mafumo Nomakha Rejoice Molefe Theodora Elizabeth Msunduzi Municipality (60%)	R1,206,600.00
2	Portion 10 of Erf 316 Edendale	Masetla Bongiwe Grace	R152,000.00
3	Erf 107 Edendale	Sithole Theobold Timothy	R766,900.00
4	Portion 14 of Erf 13 Edendale	Diaho Motselisi Ellen	R110,000.00
5	Erf 228 Plessis Laer	Midlands Dawah Centre	R331,550.00
6	Portion 15 of Erf 13 Edendale	Ngcongo Cathrine Makosazana	R1,412,000.00
7	Portion 16 of Erf 13 Edendale	Mshengu Zwelik	R173,000.00
8	Portion 20 of (2) Erf 13 Edendale	Ngcobo Jacoline	R110,000.00
9	Portion 24 of (2) of Erf 13 Eden- dale	Khanyile Johnnie	R173,000.00
10	Portion 35 of Erf 13 Edendale	Mkize Ntombizonke Florah	R120,500.00
11	Rem Erf 14 Edendale	Stott Clement Horner-Administrator	R269,600.00

27	Portion 7 of Erf 17 Edendale	Phalwana Poulo Paul & Mohloai	B404 000 00
		Manseleng Rose	R131,000.00
28	Portion 39 of Erf 17 Edendale	Mabhula Sibongile Hildah	R141,500.00
29	Erf 18 Edendale	Edmonds Edward Jubal	R446,000.00
30	Portion 1 of Erf 233 Edendale	Msimang Lawrence Bennet Mduduzi B-E	R386,150.00
31	Portion 10 of Erf 278 Edendale	Gumede Ellah	R297,950.00
32	Rem Erf 279 Edendale	Garfield Allen Ellis	R359,900.00
33	Proposed Portion of Portion 13 of Erf 4 Edendale	Koza Walter	R20,900.00
34	Portion 25 of Erf 4 Edendale	Mkize Gadeni	R198,200.00
35	Portion 28 of Erf 4 Edendale	Ndaba Josiah	R228,650.00
36	Portion 2 of Erf 8 Edendale	Tshabalala David	R849,300.00
37	Portion 5 of Erf 8 Edendale	Radebe Ellen Annie	R1,075,300.00
38	Erf 140 Plessis Laer	Rachia Bhundoo	R204,500.00
39	Erf 240 Plessis Laer	Gobind	R203,450.00
40	Erf 241 Plessis Laer	SH Joosub & Sons Pty Ltd	R204,500.00
41	Ptn 11 of Erf 12 Edendale	Lynette Thulile Zonke and Philip Mhlabumangele Ngcobo	R152,000.00
42	Erf 179 Plessis Laer	JR 1194 Inv CC	R322,100.00
43	Erf 216 Plessis Laer	Yugandran Kvishnasamy Govender & Vilasini Govender	R188,750.00
44	Erf 217 Plessis Laer	Yugandran Kvishnasamy Govender & Vilasini Govender	R188,750.00
45	Erf 218 Plessis Laer	Yugandran Kvishnasamy Govender & Vilasini Govender	R188,750.00
46	Erf 219 Plessis Laer Yugandran Kvishnasamy Govender & Vilasini Govender		R188,750.00
47	ERF 152 Plessis Laer	DH Brothers Industries (Pty) Ltd	R674,200.00
48	ERF 153 Plessis Laer	DH Brothers Industries (Pty) Ltd	R530,000.00
19	ERF 154 Plessis Laer	DH Brothers Industries (Pty) Ltd	R93,500.00
50	ERF 160 Plessis Laer	DH Brothers Industries (Pty) Ltd	R479,408.00
51	Erf 251 Plessis Laer	Tobias Ngubane and Cynthia Ngu- bane	R220,250.00
52	Erf 100 Plessis Laer	Life Abundant Ministries Trust	R278,000.00
53	Ptn 20 of Erf 4 Edendale	Thandiwe Evelinah Zimu	R35,464.00
54	Ptn 5 of Erf 16 Edendale	Wiseman Ntombela	R387,200.00
55	Ptn 9 of Erf 317 Edendale	A 2/3 share of R362 100,00 from Ntombana Clementia Mncwabe and Madoda William Khumalo	R258,470.00
56	Proposed Portion 1 of Erf 82 Plesseslaer	Dartanian Investments (Pty) Ltd	R75,020.00
57	Proposed Portion 1 of Erf 402 Plessislaer	Dartanian Investments (Pty) Ltd	R77,660.00
58	Portion 139 of Erf 15 Edendale	Nkosenye David Msomi	R215,000.00
59	Proposed Portion 1 of Erf 132 Plessislaer	Maverick Trading 1123 CC	R85,800.00
60	Proposed Portion 1 of Erf 163 Plessislaer	Maverick Trading 1123 CC	R25,300.00
61	Proposed Portion of Erf 185 Plessislaer	Maverick Trading 1123 CC	R78,100.00
62	Erf 136 Plessislaer	Ruplekha Jaggernath	R318,700.00

### **PROVINCIAL NOTICES • PROVINSIALE KENNISGEWINGS**

### **PROVINCIAL NOTICE 451 OF 2023**



### KWAZULU-NATAL GAMING AND BETTING BOARD

### NOTICE OF APPLICATIONS RECEIVED FOR

#### ACQUISITION OF CONTROLLING INTEREST OR FINANCIAL INTEREST IN THE BINGO SITE OPERATOR LICENSEES 1.

In terms of Section 34 of the KZN Gaming and Betting Act No. 08 of 2010 as amended, read with Regulation 14 of the Regulations published under the KwaZulu-Natal Gaming and Betting Act, 2010 (Act No. 08 of 2010), notice is hereby given of applications in terms of Section 43A of the Act aforesaid for Consent to Acquire a Controlling or Financial Interest in the Bingo Licensees received from the applicant mentioned below:

APPLICANT PERCENTAGE INTEREST SOUGHT		LICENSEES
Goldrush Group (Pty) Ltd: 66 Ontdekker Road,	70%	<ol> <li>Poppy Ice Trading 18 (Pty) Ltd t/a Great Bingo Vryheid: 56 Stretch Street in Vryheid.</li> </ol>
Westgate, Roodepoort, Gauteng		<ol> <li>Poppy Ice Trading 18 (Pty) Ltd t/a Great Bingo Ladysmith: ERF 14968, Dee Bee Building, 82 Murchison Street in Ladysmith.</li> </ol>

#### 2. Public inspection of application

The above-mentioned applications will, subject to any ruling by the Board to the contrary in accordance with the provisions of section 34 of the KwaZulu-Natal Gaming and Betting Act, 2010 (Act No. 08 of 2010), be open for public inspection at the offices of the Board at the address mentioned below for the period from 6 April 2023 to 20 April 2023.

The KZN Gaming & Betting Board Redlands Estate 1 George MacFarlane Wembley Pietermaritzburg

#### 5. Invitation to lodge representations

Interested persons are hereby invited to lodge any representations in respect of applications by no later than 16:00 on 20 April 2023. Representations should be in writing and must contain at least the following information:

- (a) The name of the applicant to whom the representations relate
- (b) The ground(s) on which representations are made.
- The name, address and telephone number of the person submitting the representations.
- (c) (d) An indication as to whether or not the person making the representations wishes to make oral representations when the Board hears the application.

Any representations that do not contain all of the information referred to in paragraph 3 above, will be deemed not to have been lodged with the Board and will not be considered by the Board. Representations should be addressed to:

- By Post: The Chief Executive Officer KwaZulu-Natal Gaming and Betting Board Private Bag X9102 PIETERMÄRITZBURG 3200
- Hand delivered: The Chief Executive Officer The KZN Gaming & Betting Board Redlands Estate 1 George MacFarlane Wembley Pietermaritzburg

### **PROVINSIALE KENNISGEWING 451 VAN 2023**

### KWAZULU-NATAL DOBBELARY EN WEDDERY RAAD

### 2. KENNSIGEWING VAN AANSOEK ONTVANG OM BEHERENDE BELANG OF FINANSIELE BELANGSTELLING IN 'N LISENSIE TE VERKRY

In terme van Artikel 34 van die KZN Dobbelary en Weddery Wet No. 08 van 2010 soos gewysig, saamgelees met regulasie 14 van die regulasies afgekondig kragtens die KwaZulu-Natal Dobbelary en Weddery, 2010 (Wet No. 08 van 2010) Regulasies, word hierby kennis gegee van die aansoeke in terme van Artikel 43A van die genoemde Wet te bingo Perseeloperateurs lisensie ontvang van die ondergenoemde aansoekers:

APPLIKAANT	PERSENTASIE BELANG GEVRAAGDE	LISENSIE
Goldrush Group (Pty) Ltd: 66 Ontdekker Road, Westgate,	70%	<ol> <li>Poppy Ice Trading 18 (Pty) Ltd t/a Great Bingo Vryheid: 56 Stretch Street in Vryheid.</li> </ol>
Roodepoort, Gauteng		<ol> <li>Poppy Ice Trading 18 (Pty) Ltd t/a Great Bingo Ladysmith: ERF 14968, Dee Bee Building, 82 Murchison Street in Ladysmith</li> </ol>

### 4. Openbare inspeksie van aansoeks

Die aansoekes lê, behoudens enige teenstrydige reëling deur die raad in ooreenstemming met die bepalings van artikel 34 van die KwaZulu-Natal Dobbelary en Weddery Wet, 2010 (Wet No. 08 van 2010), vir openbare inspeksie ter insae by die kantoor van die Raad by die ondergemelde adres vir die tydperk van 6 April 2023 tot 20 April 2023.

KwaZulu-Natal Dobbelary en Weddery Raad **Redlands Estate** 1 George MacFarlane Wembley Pietermaritzburg

### 5. Uitnodiging om vertoë te rig

Belanghebbende persone word hierby uitgenooi om enige vertoë ten opsigte van die aansoekers te rig teen nie later as 16:00 op 20 April 2023. Vertoë moet skriftelik geskied en moet minstens die volgende inligting bevat:

- (a) Die name van die aansoeker waarop die vertoë betrekking het;
- (b) Die grond(e) waarop die vertoë berus; (c)
  - Die naam, adres en telefoonnommer van die persoon wat die vertoë rig en
- (d) 'n Aanduiding of die persoon wat die vertoë rig ook mondelikse vertoë wil rig, aldan nie, wanneer die raad die aansoek aanhoor.

Enige vertoë wat nie al die besonderhede bevat wat in paragraaf 3 vermeld word nie, sal geag word nie by die raad ingedien te wees nie en sal nie deur die raad oorweeg word nie.

Vertoë moet gerig word aan:

Per Pos:	Die Hoof- Uitvoerende Beampte KwaZulu-Natal Dobbelary en Weddery Raad Private sak 9102 Pietermaritzburg 3200
handaftlewerings:	Die Hoof- Uitvoerende Beampte KZN Gaming & Betting Board Redlands Estate 1 George MacFarlane Wembley Pietermaritzburg

### IBHODI YEZOKUGEMBULA YAKWAZULU-NATALI

### ISAZISO NGESICELO ESAMUKELIWE

### 1. SELUNGELO LOKULAWULA NOMA LOKUHLOMULA NGOKWEZIMALI KWINDAWO EWUHLOBO LWEBINGO LOHLOBO LWELAYISENSI YOKUQHUBA IBHIZINISI LOKUGEMBULA

Ngokwesigaba **34** somthetho wezokuGembula waKwaZulu-Natali, (uMthetho No. 08 ka 2010 osuchitshiyelwe, sifundwa nesigaba **14** soMthethonqubo ngaphansi koMthetho wezokuGembula waKwaZulu-Natali, (uMthetho No. 08 ka 2010), ngalokhu lapha kunikezwa isaziso ngezicelo ngaphansi kwesigaba **43A** somthetho obalulwe ngenhla selungelo lokulawula noma lokuhlomula ngokwezimali endaweni yebhingo yohlobo lwelayisensi okuqhuba ibhizinisi lokugembula. Ngenzansi amagama ezinkampani ezifake izicelo kanye namakheli azo:

UMFAKISICELO	ISILINGANISO SOMHLOMULO	UMNINI WELAYISENSI
Goldrush Group (Pty) Ltd: 66 Ontdekker Road,	70%	<ol> <li>Poppy Ice Trading 18 (Pty) Ltd t/a Great Bingo Vryheid: 56 Stretch Street in Vryheid.</li> </ol>
Westgate, Roodepoort, Gauteng		2.Poppy Ice Trading 18 (Pty) Ltd t/a Great Bingo Ladysmith: ERF 14968, Dee Bee Building, 82 Murchison Street in Ladysmith.

### 4. Ukuhlolwa kwezicelo ngumphakathi

Lesi zicelo ezibalulwe ngenhla, kuye ngokuhambisana nanoma yisiphi isinqumo seBhodi esiphikisayo ngokwezinhlinzeko zesigaba 34 soMthetho wezokuGembula waKwaZulu-Natali ka2010 (uMthetho No. 08 ka 2010), izicelo zizokwazi ukubonwa ngumphakathi emahhovisi eBhodi kuleli kheli elibhalwe ngezansi esikhathini esisukela kumhla zingu 6 kuMbasa 2023 kuya mhla zingu 20 kuMbasa 2023.

The KZN Gaming & Betting Board Redlands Estate 1 George MacFarlane Wembley Pietermaritzburg

### 5. Isimemo sokwenza izethulo

Abantu abanentshisekelo bayamenywa ukuba benze izethulo lungakadluli mhla zinga **20 kuMbasa 2023** ngaphambi **kwehora lesine ntambama**. Izethulo kufanele zibhalwe futhi zibe nalemininingwane elandelayo:

- (a) Igama lomfakisicelo izethulo eziqondene naye;
- (b) Izizathu izethulo ezenziwa ngaphansi kwazo;
- (c) Igama, ikheli kanye nenombolo yocingo yomuntu oletha izethulo; kanye;
- (d) Nokubalula ukuthi umuntu owenza izethulo ufisa ukwenza izethulo ngomlomo uma iBhodi isilalela isicelo.

Noma iziphi izethulo ezingaluqukethe lonke lolu lwazi olubalulwe endimeni 3 ngenhla zizothathwa ngokuthi azikaze zethulwe kwiBhodi futhi iBhodi angeke izicubungule.

### Izethulo kufanele zithunyelwe ku:

- Ngeposi: The Chief Executive Officer KwaZulu-Natal Gaming and Betting Board Private Bag X9102 PIETERMARITZBURG 3200
- Ngesandla: The Chief Executive Officer The KZN Gaming & Betting Board Redlands Estate 1 George MacFarlane Wembley Pietermaritzburg

### PROVINCIAL NOTICE 452 OF 2023

-

		<b>transport</b> Department: Transport Province of KwaZulu-Natal		GAZETTE LGKZNG49-2023-MAR REGION: ALL	
1)	Application Num	nber: APP0116498	2)	Gazette Number: LGKZNG49-2023-MAR	
3)	Applicant:  MA ID NO. 2013/072 Association: NC		4)	Applicant Address: P O BOX 210 KWADLANGEZWA 3886	
5)	Existing Licence ID NO. NOT APP	• Holder: NOT APPLICABLE LICABLE	6)	Existing Licence Holder Address: NOT APPLICABLE	
7)	Type of applicat	ion: NEW OPERATING LICENCE	8)	Operating Licence Number: NOTAVAILABLE	
9)	Vehicle Type: Bl	S	10)	1 X 36+ (SEATED) + 0 (STANDING)	
11)	Region: KING CI	ETSHWAYO			
12.1	IN KZPRERC2881408 - ECHIBINI TOTAL GARAGE TO ESIKHALENI FROM TOTAL GARAGE ECHIBINI AREA WITH PASSENGERS P2/4 (R102) PICK PASSENGERS ALONG THE ROAD THROUGH THE CIRCLE INTO P535, PROCEED ALONG OVER N2 BRIDGE STRAIGHT ACROSS THE ROBOT DROP/ PICK PASSENGERS, PROCEED ALONG THE ROAD TURN LEFT UNNAMED ROAD THEN LEFT AGAIN UNNAMED ROAD, INTO RIGHT TO MAGISTRATE COURT AT ESIKHALENI DROP/ PICK PASSENGERS AND RETURN ON THE SAME ROUTE IN REVERSE WITH PASSENGERS.				
12.2	KZPRERC2881457 - ESIKHALENI TO QEDUMHAWU (OYEMENI) FROM ESIKHALENI MAGISTRATE COURT WITH PASSENGERS TURN RIGHT UMKHOLWANE ROAD TURN RIGHT UNNAMED ROAD, INTO RIGHT P535 PICI PASSENGERS PROCEED ALONG CROSS ROBOT STRAIGHT OVER N2, CARRY ON ALONG THE ROAD INTO TRAFFIC CIRCLE TOWARD UNIVERSITY OF ZULULAND PICK/ DROP DEMACATED BUS STOP, THROUGH CIRCLE AGAIN PASS THE UNIVERSITY AND ONGOYE HIGH BECOMES GRAVEL ROAD, PASS MKHWANAZI TRADITIONAL COURT PICK/ DROP 518 PROCEED STRAIGHT, PASS ONGOYE MOUNTAINS, CROSS OVER SMALL RIVER BRIDGE INTO THE LEFT TURN CROSS ROADS D1556 PICK/ DROP ALONG NTSHIDI SCHOOL AND NDABAYAMAZIMELA SCHOOL, PROCEED ALONG CROSS ANOTHER SMALL BRIDGE OVER MHLATHUZANA RIVER STRAIGHT INTO QEDUMHAWU STORE AND RETURN ON THE SAME ROUTE IN REVERSE WITH PASSENGERS.				
12.3	KZPRERC2881506 - QEDUMHAWU (OYEMENI) TO GINGINDLOVU FROM QEDUMHAWU STORE WITH PASSENGERS PROCEED STRAIGHT ALONG CROSS OVER MHLATHUZANA RIVER, STRAIGHT ONWARD THE ROAD PASS OVER SMALL BRIDGE, PASS NDABAYAMAZIMELA SCHOOL ALSO NTSHIDI SCHOOL ALONG PICK/ DROP D1556, TURN RIGHT ON CROSS ROAD PASS SMALL RIVER BRIDGES, PASS ONGOYE MOUNTAIN, PROCEED STRAIGHT P518 PICK/ DROP ALONG PASS MKHWANAZI TRADITIONAL COURT, ONGOYE SCHOOL, THROUGH UNIVERSITY CIRCLE PICK/ DROP, PROCEED STRAIGHT TILL R102 CIRCLE TAKE RIGHT R102 PROCEED STRAIGHT PICK/ DROP, TURN LEFT MTHUNZINI ROAD OVER N2 HIGHWAY TILL MTUNZINI SPAR, RETURN BACK MTHUNZINI ROAD, TURN LEFT REJOIN R102 PICK/ DROP ALONG TURN LEFT R66T JUNCTION, THEN RIGHT TURN R102 INTO RIGHT UNNAMED ROAD (MAIN STREET) LEADING TO GINGINDLOVU BUS RANK DROPPING/ PICKING PASSENGERS AND RETURN ON THE SAME ROUTE IN REVERSE WITH PASSENGERS.				
12.4	FROM QEDUMH/ PASS OVER SM/ D1556 & D518 TC MHLATHUZE RIV RIGHT TURN R3 TO RIGHT STATI STRAIGHT, TURI LEFT ALTON ALL RIGHT KRUGER CENTRAL ARTEF	ALL BRIDGE, PASS NDABAYAMAZIMELA SCHOOL, ALSO NT D EKUPHUMULENI CLINIC DROP/ PICK PASSENGERS, RETL 'ER BRIDGE PROCEED ALONG, TURN RIGHT R34/ P430 PIC 4/ MAIN ROAD, PROCEED STRAIGHT, RIGHT TURN GRAHAM ON BUS RANK DROPPING OFF CARRY ON RIGHT TANNER N LEFT ROBOT UNNAMED ROAD, LEFT TURN KRAFT ALLEE JMINA ALLEE, TURN LEFT AT ROBOT BALLION BLVD, LEFT RAND, RIGHT T JUNCTION, LEFT CROSS ROADS, TURN LE	SHIDI SC JRN BACP K/ DROP, M HIGHW, INTO, RIC , RIGHT TURN KR FT UNNA S (R34) S	FURN GELEIERGANG AND RETURN BACK KRAFT ALLEE, TURN IUGER RAND BUS PARK IN RICHARDS BAY DROPPING OFF, INTO MED ROAD/ EAST CENTRAL ARTERIAL, RIGHT TURN NORTH TICKING ON THE LEFT BECOMES ANGLERS ROAD TO MEERENSEE	

		<b>transport</b> Department: Transport Province of KwaZulu-Natal		GAZETTE LGKZNG49-2023-MAR REGION: ALL
1)	Application Nur	nber: APP0149359	2)	Gazette Number: LGKZNG49-2023-MAR
3)	Applicant: NK S ID NO. 78103153 Association: TU		4)	Applicant Address: P.O BOX 157 TUGELA FERRY 3010
5)	Existing Licence ID NO. NOT APP	e Holder: NOT APPLICABLE PLICABLE	6)	Existing Licence Holder Address: NOT APPLICABLE
7)	Type of applicat	tion: NEW OPERATING LICENCE	8)	Operating Licence Number: NOTAVAILABLE
9)	Vehicle Type: M	IINIBUS	10)	1 X 15 (SEATED) + 0 (STANDING)
11)	Region: UMZIN	YATHI		
12.1	MBANGWENI, O WITH RETIEF, T	PHATE, OPHATE, THEN TURN LEFT WITH P73 TO R	74, THEN TURN RI	A-KOPI, THEN KWAKOPI TURN RIGHT WITH P128 PASS GHT WITH R74 STRAIGHT TO RETIEF STREET, THEN TURN LEFT TREET TO WEENEN TAXI RANK DROP OFF AND RETURN BACK
12.2	196RCN8500T636 - FROM TUGELA FERRY TAXI RANK TURN LEFT INTO R33, FOLLOW R33 PASS CWAKA, PASS POMEROY, PASS HELPMEKAAR POLICE STATION, CARRY ON WITH R33 TO WILSON STREET TILL SECOND ROBOTS, TURN LEFT INTO WILSON STREET, TURN WITH VICTORIA STREET, THEN TURN LEFT TO DUNDEE TAXI RANK, DROP OFF AND PICK UP AND RETURN BACK WITH PASSENGERS USING THE SAME ROUTE.			
12.3				R33, TURN RIGHT INTO P1272 PASS SIVIVANENI PICK AND DROP, II DROP OFF AND PICK UP AND RETURN USING THE SAME ROUTE
12.4				OSPITAL, PASS NGIDI PICK UP AND DROP OFF PASS CWAKA THEN ENI AND RETURN WITH THE PASSENGERS USING THE SAME
12.5		)0052781 - TUGELA FERRY TO POMEROY ED TAXI RANK IN TUGELA FERRY INTO R33 AND PR	OCEED TO POME	ROY TAXI RANK, RETURN ALONG THE SAME ROUTE.

		<b>transport</b> Department: Transport Province of KwaZulu-Natal		GAZETTE LGKZNG49-2023-MAR REGION: ALL
1)	Application Nun	nber: APP0149363	2)	Gazette Number: LGKZNG49-2023-MAR
3)	Applicant: NK S ID NO. 78103153 Association: TU		4)	Applicant Address: P.O BOX 157 TUGELA FERRY 3010
5)	Existing Licence ID NO. NOT APF	e Holder: NOT APPLICABLE PLICABLE	6)	Existing Licence Holder Address: NOT APPLICABLE
7)	Type of applicat	ion: NEW OPERATING LICENCE	8)	Operating Licence Number: NOTAVAILABLE
9) 11)	Vehicle Type: M Region: UMZIN)		10)	1 X 15 (SEATED) + 0 (STANDING)
12.1	1 196RCN8500T620 - FROM TUGELA FERRY TAXI RANK, TURN LEFT WITH R33 TO KWA-KOPI, THEN KWAKOPI TURN RIGHT WITH P128 PASS MBANGWENI, OPHATE, OPHATE, THEN TURN LEFT WITH P73 TO R74, THEN TURN RIGHT WITH R74 STRAIGHT TO RETIEF STREET, THEN TURN LEFT WITH RETIEF, TURN LEFT WITH BELL STREET, TURN RIGHT WITH VOORTREKKER STREET TO WEENEN TAXI RANK DROP OFF AND RETURN BACK WITH PASSENGERS USING THE SAME ROUTE.			
12.2	196RCN8500T636 - FROM TUGELA FERRY TAXI RANK TURN LEFT INTO R33, FOLLOW R33 PASS CWAKA, PASS POMEROY, PASS HELPMEKAAR POLICE STATION, CARRY ON WITH R33 TO WILSON STREET TILL SECOND ROBOTS, TURN LEFT INTO WILSON STREET, TURN WITH VICTORIA STREET, THEN TURN LEFT TO DUNDEE TAXI RANK, DROP OFF AND PICK UP AND RETURN BACK WITH PASSENGERS USING THE SAME ROUTE.			
12.3				R33, TURN RIGHT INTO P1272 PASS SIVIVANENI PICK AND DROP, II DROP OFF AND PICK UP AND RETURN USING THE SAME ROUTE
12.4				OSPITAL, PASS NGIDI PICK UP AND DROP OFF PASS CWAKA THEN ENI AND RETURN WITH THE PASSENGERS USING THE SAME
12.5		0052781 - TUGELA FERRY TO POMEROY ED TAXI RANK IN TUGELA FERRY INTO R33 AND P	ROCEED TO POME	ROY TAXI RANK, RETURN ALONG THE SAME ROUTE.

		<b>transport</b> Department: Transport		GAZETTE LGKZNG49-2023-MAR	
	ANNU ANNU	Province of KwaZulu-Natal		REGION: ALL	
1) 3)	Applicant: GB Z ID NO. 62030708		2) 4)	Gazette Number: LGKZNG49-2023-MAR Applicant Address: 44 STRAWBERRY ROAD NEWLANDS WEST	
5)	Existing Licence ID NO. 67021153	<b>e Holder:</b> SR ZULU 350089	6)	4037 Existing Licence Holder Address: P O BOX 76242 MARBLE RAY, NEWLANDS WEST DURBAN, KWA ZULU NATAL KWA-ZULU NATAL 4035	
7)	Type of applicat	tion: DECEASED TRANSFER AND NEW OPERATING	8)	Operating Licence Number: LKNKZN0131384	
9)	Vehicle Type: M	IINIBUS TAXI	10)	1 X 9-16 (SEATED) + 0 (STANDING)	
11)	Region: GREAT				
12.1		00048158 - KWA-MASHU TOWNSHIP TO DURBAN			
	ALONG THE WE	SHU TAXI RANK, INTO MALANDELA HOAD, INTO INANDA HOA STERN FREEWAY (N3), LEFT INTO BEREA ROAD NORTH, INT CIAL, LEFT INTO FIELD STREET TO SOLDIER'S WAY TAXI RAN	O OLD	INANDA HIGHWAY, RIGHT INTO N2, INTO WESTERN FREEWAY (N3) DUTCH ROAD, ALICE STREET, RIGHT INTO GREY STREET, LEFT	
	FROM COMMER	ICIAL ROAD, TURN RIGHT INTO GARDNER STREET, RIGHT IN	ITO PIN	E STREET TO WESTERN FREEWAY.	
		'S WAY TAXI RANK, TO FIELD STREET, LEFT INTO LEOPOLD AD OFF-RAMP, INANDA HIGHWAY, MALANDELA ROAD.	STREE	T, TO CANNONGATE ROAD, INTO WESTERN FREEWAY (N3), INTO	
12.2	2206UB21004R0	0048164 - FROM KWAMASHU SECTIONS C,D,& B,K & J AND L	& M TO	DURBAN	
	2.1 C, D & B:				
	ROAD, INTO INA	D, RIGHT INTO ISIGWEGWE ROAD, INTO ISIPINGO ROAD, LEF INDA HIGHWAY, RIGHT INTO N2, INTO WESTERN FREEWAY ( ALICE STREET, RIGHT INTO GREY STREET, LEFT INTO COMM	N3) ALC	AMANZIMTOTI ROAD, LEFT INTO MALANDELA ROAD, INTO INANDA NG WESTERN FREEWAY (N3), LEFT TO BEREA ROAD NORTH, OLD ., LEFT INTO FIELD TO SOLDIER'S WAY TAXI RANK.	
	ALTERNATIVEL	Υ.			
	FROM COMMER	CIAL ROAD, RIGHT GARDNER STREET, RIGHT INTO PINE ST	REET IN	ITO WESTERN FREEWAY.	
	ALTERNATIVEL	Υ.			
		DAD, M25, N2, INTO WESTERN FREEWAY (N3).			
	MKHIWANE ROA RIGHT INTO N2	AD, RIGHT INTO NYALA ROAD, INTO UNDLONDLO ROAD, RIGI	HT INTO	T INTO MPANGELE ROAD, LEFT INTO MCAKA ROAD, LEFT INTO MALANDELA ROAD, INANDA ROAD, INTO INDANDA HIGHWAY, FREEWAY (N3), LEFT TO BEREA ROAD NORTH,INTO OLD DUTCH NTO FIELD, TO SOLDIER'S WAY TAXI RANK.	
	ALTERNATIVEL	Y			
	FROM COMMER	CIAL ROAD, RIGHT INTO GARDNER STREET, RIGHT INTO PI	NE STRI	EET TO WESTERN FREEWAY.	
	ALTERNATIVEL	Υ.			
	MALANDELA RC	0AD, M25, N2, INTO WESTERN FREEWAY (N3).			
	2.3. L & M:				
	MALANDELA RC FREEWAY (N3),		O N2 W	TO ZULU ROAD, LEFT INTO NTOMBELA ROAD, RIGHT INTO ESTERN FREEWAY (N3) EAST BOUND, ALONG TO WESTERN SHT INTO GREY STREET, LEFT INTO COMMERCIAL, LEFT INTO	
	ALTERNATIVEL	Υ.			
	FROM COMMER	CIAL ROAD, RIGHT INTO GARDNER STREET, RIGHT INTO PI	NE STRI	EET TO WESTERN FREEWAY.	
	ALTERNATIVEL	Υ.			
	MALANDELA RC	DAD, M25, N2, INTO WESTERN FREEWAY (N3).			
	ALTERNATIVEL	Υ.			
	NYALA ROAD, LEFT INTO PHITHI, INTO MDONI ROAD, NYALA, INTO MBONDWE ROAD, RIGHT INTO SIBISI ROAD, INTO MKHWANAZI ROAD, LEFT INTO MAKHATHINI ROAD, LEFT INTO MLANGENI ROAD, LEFT INTO NTOMBELA ROAD INTO INANDA ROAD, INTOINANDA HIGHWAY, RIGHT INTO N2 INTO WESTERN FREEWAY (N3) EAST BOUND, ALONG TO WESTERN FREEWAY (N3), LEFT TO BEREA ROAD NORTH, INTO OLD DUTCH ROAD, ALICE STREET, RIGHT INTO GREY STREET, LEFT INTO COMMERCIAL, LEFT INTO FIELD STREET, TO SOLDIER'S WAY TAXI RANK.				
	ALTERNATIVEL	Υ.			
	FROM COMMER	CIAL ROAD, RIGHT INTO GARDNER STREET, RIGHT INTO PI	NE STRI	EET TO WESTERN FREEWAY.	
	ALTERNATIVEL	Υ.			
	MALANDELA RC	DAD, M25, N2 INTO WESTERN FREEWAY (N3).			

		transport	GAZETTE
22		Department:	LGKZNG49-2023-MAR
		Transport	
	State	Province of KwaZulu-Nata	HEGION, ALL
12.3		00048168 - KWA-MASHU TO PINETOWN	
	MALANDELA RO	AD, LEFT INTO BHEJANE ROAD, ALON	APPROVED TAXI RANK IN PINETOWN VIA BESTER, CROSSROADS DIRECT AND RETURN.ALONG 3 BHEJANE ROAD, LEFT INTO SIBISI ROAD, RIGHT INTO NYALA ROAD, RIGHT INTO BHUNGEZI 25 ON- RAMP AND PROCEED TO BESTER'S TAXI RANK.
	PROCEED TO C	ROSSROADS TAXI RANK.	), RIGHT INTO ZULU ROAD, LEFT INTO NTOMBELA ROAD, LEFT INTO MALANDELA ROAD AND
	INTO THE N2, RI INTO HILL STRE	GHT INTO M19, ALONG THE M19, INTO ET AND PROCEED TO THE TAXI RANK.	Y OF THE ROUTES ABOVE INTO AND ALONG MALANDELA ROAD, INTO INANDA ROAD, RIGHT ST.JOHN AVENUE, RIGHT INTO OLD MAIN ROAD (M31), LEFT INTO CROMPTON ROAD, RIGHT
12.4		00048169 - KWA-MASHU TO STANGER	
	ALONG MALAND	ELA ROAD, RIGHT INTO M25, LEFT INT	10VED TAXI RANK IN STANGER TO VERULAM O THE N2, ALONG THE N2 LEFT INTO M41, ALONG THE M41 RIGHT INTO WICK STREET, LEFT GHT INTO R102, PROCEED ALONG R102, PROCEED ALONG R102 TO STANGER DIRECT AND
12.5	2206UW2206RK0	00048170 - KWA-MASHU TO PINETOWN	
12.6	INTO OLD MAIN	AD, INANDA ROAD, INANDA HIGHWAY, ROAD (M31),LEFT INTO CROMPTON ST 20048172 - KWA-MASHU TO VERULAM	RIGHT INTO THE M19, ALONG M19, LEFT INTO SHEPSTONE ROAD, INTO BEVISS ROAD, RIGHT REET, RIGHT INTO HILL STREET AND PROCEED TO THE TAXI RANK IN HILL STREET.
	KWA-MASHU ST	ATION, INTO MALANDELA ROAD, INTO	HUNSLET ROAD, RIGHT INTO ABERDARE DRIVE, LEFT INTO PHOENIX HIGHWAY, LEFT INTO
	R102, ALONG R1	102, RIGHT INTO NORTHERN DRIVE, RI O BHUNGEZI ROAD, LEFT INTO NYALA	INTO IRELAND STREET, RIGHT INTO MOSS STREET RIGHT INTO WICKS STREET, LEFT INTO GHT INTO PHOENIX HIGHWAY, RIGHT INTO INDUSTRIAL PARK ROAD, INTO NTUZUMA ACCESS , RIGHT INTO BHEJANE ROAD AND PROCEED TO THE RANK ON MALANDELA ROAD AT KWA-
12.7	2206UW2206M10	00048173 - KWA-MASHU TO POINT	
	ROAD, RIGHT IN	TO BRICKHILL ROAD, INTO POINT ROA	
		MALANDELA ROAD, RIGHT INTO BAY TER MALANDELA ROAD, INTO KWA-MASHU	RACE ROAD, RIGHT INTO STANGER STREET, INTO ARGYLE ROAD, INTO UMGENI ROAD, INTO TAXI RANK.
12.8		00048174 - KWA-MASHU TO KWA-MASH	
	ROAD, LEFT INT PHEPHELO ROA	O SIKHINDI ROAD, LEFT INTO GIYA RO \D, RIGHT INTO MQHINO ROAD, RIGHT D, INTO SIGWEGWE ROAD, INTO UMSL	K (UMSUNDUZI ROAD) INTO AMANZIMTOTI ROAD, UBUBANE ROAD, LEFT INTO ISIHLABELELO AD, RIGHT INTO INTO THABATHA ROAD, RIGHT INTO SIKHINDI ROAD AND BACK TO ISIHLABELELO ROAD, VIA NDUZI ROAD TO KWA-MASHU TAXI RANK (UMSUNDUZI RANK) AND BACK WITH THE SAME
12.9	2206UW2206UW	00048175 - CROSSROADS TO KWA-MA	SHU
	RIGHT INTO AM	ANZIMTOTI ROAD, RIGHT INTO ISIPING	DELA ROAD, INTO UBUBANE ROAD, RIGHT INTO SIGWEGWE ROAD, LEFT INTO INGOME ROAD, O ROAD AND RETURN BACK ALONG THE SAME ROUTE.
	LUTHULI ROAD,		TION VIA MALANDELA ROAD, RIGHT INTO NTOMBELA ROAD, RIGHT INTO ZULU ROAD, LEFT INTO INTO HLOBANI ROAD, LEFT INTO BHEJANE ROAD INTO KWA-MASHU TAXI RANK (MALANDELA
12.10	2206UW2206UD0	00048176 - KWA-MASHU TOWNSHIP TO	KWA-MASHU L & M
		SHU TO CROSSROADS.	
			ELA ROAD, LEFT INTO BHEJANE ROAD, RIGHT INTO HLOBANE ROAD, LEFT INTO NDLONDLO OAD, LEFT INTO NTOMBELA ROAD INTO MALANDELA ROAD (CROSSROAD TAXI RANK).
	10.2 FROM KWA	-MASHU TO M SECTION (NHLUNGWAN	E).
			LEFT INTO BHEJANE ROAD, LEFT INTO NYALA ROAD LEFT INTO MPUKANE ROAD, RIGHT INTO NTUZUMA ACCESS ROAD, RIGHT INTO M25, INTO BESTER TAXI RANK AND RETURN ALONG THE
	10.3 FROM KWA	-MASHU TO BESTER	
			DELA ROAD, INTO BHEJANE ROAD, LEFT INTO SIBISI ROAD, RIGHT INTO NYALA ROAD, RIGHT OAD, TO BESTER RANK AND RETURN ALONG THE SAME ROUTE.
		-MASHU TO L SECTION	
		XI RANK INTO MALANDELA ROAD, INTO TO IMBONDWE ROAD, LEFT INTO PHITH	D BHEJANE ROAD, LEFT INTO NYALA ROAD, INTO MBONDWE ROAD,RIGHT INTO INGCEBO II ROAD,DIRECT AND RETURN.
	10.5 FROM KWA	-MASHU TAXI RANK TO N SECTION.	
			D, INTO BHEJANE ROAD, LEFT INTO NYALA ROAD, INTO UNDIYAZANA DRIVE, LEFT INTO I INTO UMATHINTA DRIVE, LEFT INTO IBOHLOLOLO DRIVE, AND RETURN ALONG THE SAME
	10.6 KWA-MASH	U TAXI RANK TO K & J.	
		ROAD, LEFT INTO QOPHAMUTHI ROAI	D, RIGHT INTO MKHIWANE ROAD, LEFT INTO MCAKA ROAD, RIGHT INTO MPANGELE ROAD, LEFT D, LEFT INTO SAGWACA ROAD, RIGHT INTO NKONJANE ROAD LEFT INTO MALANDELA ROAD,



# transport

Department: Transport Province of KwaZulu-Natal



**REGION: ALL** 

12.11

2206UW2206UW00049427 - CONDITIONS: 1. PASSENGERS MAY BE PICKED UP AND /OR SET DOWN ONLY AT DESIGNATED TAXI RANKS OR TAXI STOPS, WHICH SHALL EXCLUDE BUS STOPS. 2. ENTRY OR RANKING ON PRIVATE PROPERTY IS NOT PERMITED WITHOUT THE WRITTEN PERMISSION OF THE LANDLORD, A COPY OF WHICH MUST

22 ENTRY OF BANKING OF THIS HOT FERTILIS WOTFERMITED WITHOUT THE WITH TEXT ELIMISSION OF THE EMPLOYED, MOST TO THIS HILD WITHOUT HAVING ENTERED INTO AN AGREEMENT WITH OTHER OPERATORS ON A COMMON ROUTE AS CONTEMPLATED BY SECTION 88(2)(B)OF ACT 22 OF 2000, THE PICKING UP OR SETTING DOWN OF PASSENGERS ON SUCH ROUTE IS NOT PERMITTED. A COPY OF SUCH AGREEMENT MUST

4. A RANKS, WHETHER ON-STREET OR OFF-STREET, ONLY THE TAXIS THAT CAN BE ACCOMODATED IN THE DEMARCATED AREA MAY OCCUPY THE

 A HANKS, WHETHER ON STREET OR OFF-STREET, ONLY THE TAXIS THAT CAN BE ACCOMODATED IN THE DEMARCATED AREA MAY OCCUPY THE RANK, EXCESS VEHICLES MUST HOLD ELSEWHERE.
 S. RANK PERMITS OR LETTERS OF AUTHORITY MUST BE PRODUCED IN RESPECT OF ALL RANKS IN MUNICIPAL AREA, IN PARTICULAR MAJOR TOWNS AND CITIES AND IN PARTICULAR INTER-PROVINCIAL DESTINATIONS.
 THE ALLOCATION OF ANY ROUTE OR PORTION OF A ROUTE IS SUBJECT TO THE CONDITION THAT IT HAS BEEN APPROVED AND ALLOCATED IN GOOD FAITH AND THAT SUCH ROUTE WILL BE INVALID SHOULD IT TRANSPIRE THAT THE ROUTE OR PORTION THEREOF WILL, OR HAS CAUSED CONFLICT DUE TO IT HAVING BEEN APPROVED BASED ON INCORRECT OR FALSE INFORMATION SUPPLIED TO THE BOARD OR AS A RESULT OF AN ERRORS. IN SUCH INSTANCE THE OPERATING LICENCE MUST BE REFURNED TO THE BOARD FOR CORRECTION. THE VEHICLE MUST BE COVERED BY MOTOR VEHICLE INSURANCE AS WELL AS PERSONAL LIABILITY INSURANCE

	<b>transport</b> Department: Transport Province of KwaZulu-Natal		GAZETTE LGKZNG49-2023-MAR REGION: ALL
1)	Application Number: APP0150497	2)	Gazette Number: LGKZNG49-2023-MAR
3)	Applicant: MG ZULU ID NO. 5501295748083 Association: NOT AVAILABLE	4)	Applicant Address: WHITE CITY UMZIMKHULU 3297
5)	Existing Licence Holder: NOT APPLICABLE ID NO. NOT APPLICABLE	6)	Existing Licence Holder Address: NOT APPLICABLE
7)	Type of application: NEW OPERATING LICENCE	8)	Operating Licence Number: NOTAVAILABLE
9)	Vehicle Type: MINIBUS	10)	1 X 15 (SEATED) + 0 (STANDING)
11)	Region: UMGUNGUNDLOVU		
12.1	KZPRERC2905222 - SCHOLARS AND THEIR PERSONAL EFFECTS: WHITE CITY AREA, UMZIMKHULU TO ST MICHAEL SECONDARY SCHOO THE VEHICLE STARTS AT HOME, WHITE CITY AREA TURN LEFT TO UNN RESIDENCE THEN PROCEED STRAIGHT AND PICK UP 2 LEARNERS AT L MJOLI RESIDENCE THEN TURN RIGHT AND PROCEED STRAIGHT TO PIC LEFT TO UNNAMED ROAD PROCEED STRAIGHT TURN LEFT TO UNNAMI SECONDARY SCHOOL AND DROP OFF ALL LEARNERS. I THEN RETURN HOME AND PARK THE VEHICLE AND WAIT FOR SCHOO RESPECTIVE HOMES.	IAMED ROAE LANGA RESII CK UP 4 LEAI ED ROAD, TH	DENCE TURN LEFT THEN PROCEED TO PICK UP 3 LEARNERS AT RNERS AT NJILO RESIDENCE, PROCEED STRAIGHT AND TURN HEN PROCEED STRAIGHT UNTIL REACHING ST MICHAEL

		<b>transport</b> Department: Transport Province of KwaZulu-Natal		<b>GAZETTE</b> LGKZNG49-2023-MAR REGION: ALL
1)	Application Nun	nber: APP0150507	2)	Gazette Number: LGKZNG49-2023-MAR
3)	Applicant: HX Z ID NO. 66102356 Association: NC	649084	4)	Applicant Address: MVUBUKAZI A/A UMZIMKHULU 3297
5)	Existing Licence ID NO. NOT APP	B <b>Holder:</b> NOT APPLICABLE LICABLE	6)	Existing Licence Holder Address: NOT APPLICABLE
7)	Type of applicat	ion: NEW OPERATING LICENCE	8)	Operating Licence Number: NOTAVAILABLE
9)	Vehicle Type: M	INIBUS	10)	1 X 14 (SEATED) + 0 (STANDING)
11)	Region: UMGUN	IGUNDLOVU		
12.1	KWA ZUNGU RE THE VEHICLE S' STRAIGHT AND LEARNERS AT N PROCEED STRA ROAD PROCEED STRA ROAD PROCEED S' PROCEED STRA JUNIOR SECONI	ICK UP 3 LEARNERS AT MNOINI RESIDENCE PROCEE TURN LEFT TO UNNAMED ROAD PROCEED STRAIGHT IOMVILO RESIDENCE, PROCEED STRAIGHT TURN RIG IGHT TURN LEFT TO UNNAMED ROAD PROCEED STF 0 AND CURVE LEFT THEN PROCEED STRAIGHT AND MED ROAD, PROCEED STRAIGHT AND REACH UMZIN FRAIGHT AND REACH DRC SENIOR SECONDARY SCH IGHT PASS NOGIXA LODGE, PROCEED STRAIGHT TU DARY SCHOOL AND DROP 6 LEARNERS.	UKAZI ADMINIS D STRAIGHT PI T PICK UP 3 LEA GHT TO UNNAM AAIGHT TO JOIN TURN LEFT TO F MKHULU JUNIOF HOOL AND DROF JRN RIGHT TO U	SECONDARY SCHOOL TRATION TURN RIGHT TO JOIN UNNAMED ROAD THEN PROCEED CK UP 4 LEARNERS AT DIDI RESIDENCE THEN PROCEED NNERS AT JORWENI RESIDENCE, PROCEED STRAIGHT PICK UP 2 ED ROAD AND PICK UP 3 LEARNERS AT NGCONGO RESIDENCE, I NGCONGO L5380 PROCEED STRAIGHT TURN RIGHT TO D242G P 601-2 PROCEED TURN RIGHT THEN PROCEED STRAIGHT TURN 3 SECONDARY SCHOOL AND DROP OFF 5 LEARNERS TURN RIGHT 9 OFF 4 LEARNERS U-TURN TO PROCEED STRAIGHT TO JOIN R56 INNAMED ROAD PROCEED STRAIGHT AND REACH CLYSESDALE ROUTE TO DROP OFF ALL LEARNERS AT THEIR RESPECTIVE

		<b>transport</b> Department: Transport Province of KwaZulu-Natal		GAZETTE LGKZNG49-2023-MAR REGION: ALL
1)	Application Nur	nber: APP0150518	2)	Gazette Number: LGKZNG49-2023-MAR
3)	Applicant: NC S ID NO. 52071209 Association: NC	938085	4)	Applicant Address: MFULAMHLE LOCATION UMZIMKHULU 3297
5)	Existing Licence ID NO. NOT APP	e Holder: NOT APPLICABLE PLICABLE	6)	Existing Licence Holder Address: NOT APPLICABLE
7)	Type of applicat	tion: NEW OPERATING LICENCE	8)	Operating Licence Number: NOTAVAILABLE
9)	Vehicle Type: M	INIBUS	10)	1 X 14 (SEATED) + 0 (STANDING)
11)	Region: UMGUN	IGUNDLOVU		
12.1	MFULAMHLE LO THE VEHICLE S' STRAIGHT AND UP 3 LEARNERS PICK UP 3 LEAR STRAIGHT TUAR STRAIGHT TUAR AND DROP OFF THEN GO BACK	PICK UP 2 LEARNERS AT MBIKO RESIDENCE PROCE AT GIGHA RESIDENCE PROCEED STRAIGHT TURN NERS AT CHIYA RESIDENCE PROCEED STRAIGHT N LEFT TO JOIN P749 PROCEED STRAIGHT PASS NYI DIN P6A3 AND PROCEED STRAIGHT TO JOIN UNNAM ALL LEARNERS.	HULU PROCEED EED STRAIGHT T LEFT AND PICK URN RIGHT AND ENYEZI SP SCHO IED ROAD PROC	STRAIGHT TURN LEFT TO JOIN UNNAMED ROAD PROCEED URN RIGHT TO JOIN UNNAMED ROAD PROCEED STRAIGHT PICK JP 2 LEARNERS AT DZANIBE RESIDENCE PROCEED STRAIGHT PICK UP 3 LEARNERS AT NEGUSE RESIDENCE PROCEED JOL PROCEED STRAIGHT PASS UMZIMKHULU HOSPITAL PROCEED EED STRAIGHT TILL I REACH DRC SENIOR SECONDARY SCHOOL USE THE SAME ROUTE IN THE AFTERNOON WHEN PICKING THEM

		<b>transport</b> Department: Transport Province of KwaZulu-Natal		<b>GAZETTE</b> LGKZNG49-2023-MAR REGION: ALL
1)	Application Nun	<b>1ber:</b> APP0150529	2)	Gazette Number: LGKZNG49-2023-MAR
3)	Applicant: NP N ID NO. 75080818 Association: NC	311080	4)	Applicant Address: MVUBUKAZI LOCATION UMZIMKHULU 3297
5)	Existing Licence ID NO. NOT APP	Be Holder: NOT APPLICABLE LICABLE	6)	Existing Licence Holder Address: NOT APPLICABLE
7)	Type of applicat	ion: NEW OPERATING LICENCE	8)	Operating Licence Number: NOTAVAILABLE
9) 11)	Vehicle Type: M Region: UMGUN		10)	1 X 15 (SEATED) + 0 (STANDING)
12.1	MBHELE RESIDE THE VEHICLE S' LEARNERS AT E PHUNGULA RES TURN RIGHT PAS SECONDARY SC AND REACH VU ROAD PROCEEL	AE RESIDENCE PROCEED STRAIGHT PICK 2 LEARN IDENCE PROCEED TURN LEFT TO UNNAMED ROAD OCEED STRAIGHT TO JOIN L5380 PROCEED STRAI MOUNTAIN VIEW, PROCEED STRAIGHT TURN RIG HOOL AND DROP OFF 5 LEARNERS PROCEED STR MAZONKE JUNIOR PRIMARY SCHOOL AND DROP O D STRAIGHT AND REACH CLYDESDALE SENIOR SEC AND PARK THE VEHICLE WAITING FOR SCHOOL D	KAZI, TURN LEFT NERS AT MJOLI R D PROCEED STRA IGHT TURN RIGHT HT TO UNNAMED RAIGHT TURN RIG IFF 4 LEARNERS L CONDARY SCHOO	TO JOIN UNNAMED ROAD PROCEED STRAIGHT PICK UP 3 ESIDENCE PROCEED STRAIGHT PICK UP 3 LEARNERS AT NIGHT PICK UP 3 LEARNERS AT DLAMINI RESIDENCE PROCEED TO D2426 PROCEED STRAIGHT TURN RIGHT TO P601-2 PROCEED ROAD PROCEED STRAIGHT AND REACH UMZIMKHULU JUNIOR HT PROCEED STRAIGHT TURN LEFT TO R56 PROCEED STRAIGHT J-TURN TO R56 PROCEED STRAIGHT TURN LEFT TO UNNAMED

	<b>transport</b> Department:         Transport         Province of KwaZulu-Natal		GAZETTE LGKZNG49-2023-MAR REGION: ALL
1)	Application Number: APP0150533	2)	Gazette Number: LGKZNG49-2023-MAR
3)	Applicant: BE MBADU ID NO. 9508285472083 Association: NOT AVAILABLE	4)	Applicant Address: SENTI LOCATION UMZIMKHULU 3297
5)	Existing Licence Holder: NOT APPLICABLE ID NO. NOT APPLICABLE	6)	Existing Licence Holder Address: NOT APPLICABLE
7)	Type of application: NEW OPERATING LICENCE	8)	Operating Licence Number: NOTAVAILABLE
9)	Vehicle Type: MINIBUS	10)	1 X 15 (SEATED) + 0 (STANDING)
11)	Region: UMGUNGUNDLOVU		
12.1	KZPRERC2904928 - SCHOLARS AND THEIR PERSONAL EFFECTS: KWA MBADU, SENTI LOCATION TO ZWELINZIMA SENIOR SECONDARY S THE VEHICLE STARTS AT HOME KWA MBADU AT SENTI LOCATION, TUR SIBENI RESIDENCE PROCEED STRAIGHT TURN LEFT PROCEED PICK UI UNNAMED ROAD PROCEED PICK UP 3 LEARNERS AT NCOBEL RESIDEN LEARNERS AT NKABANE RESIDENCE PROCEED STRAIGHT PASS MCEB PICK UP 2 LEARNERS AT NDADANE RESIDENCE PROCEED AND TURN L PROCEED STRAIGHT AND REACH ZWELINZIMA SENIOR SECONDARY S I THEN RETURN HOME AND PARK THE VEHICLE AND WAIT FOR SCHOO THEIR RESPECTIVE HOMES.	IN RIGHT TO P 4 LEARNEF ICE, PROCEE A JUNIOR SE LEFT TO JOIN CHOOL AND	AS AT LR/JOLI RESIDENCE PROCEED STRAIGHT TURN LEFT TO ED STRAIGHT TURN LEFT TO UNNAMED ROAD THEN PICK UP 4 ECONDARY SCHOOL THEN TURN RIGHT TO UNNAMED ROAD AND LS385 ROAD PROCEED THEN TURN LEFT TO JOIN D2412 ROAD DROP OFF ALL LEARNERS

		<b>transport</b> Department: Transport Province of KwaZulu-Natal		GAZETTE LGKZNG49-2023-MAR REGION: ALL
1)	Application Nun	nber: APP0150538	2)	Gazette Number: LGKZNG49-2023-MAR
3)	Applicant: SC N ID NO. 67051059 Association: NC	973083	4)	Applicant Address: DUMISA LOCATION UMZIMKULU 3297
5)	Existing Licence ID NO. NOT APF	e Holder: NOT APPLICABLE PLICABLE	6)	Existing Licence Holder Address: NOT APPLICABLE
7)	Type of applicat	ion: NEW OPERATING LICENCE	8)	Operating Licence Number: NOTAVAILABLE
9)	Vehicle Type: M	INIBUS	10)	1 X 15 (SEATED) + 0 (STANDING)
11)	Region: UMGUN	IGUNDLOVU		
12.1	NGCONGO RES THE VEHICLE S' AND PICK UP 3 I UNNAMED ROAI ROAD PROCEEL AT T-JUNCTION TURN LEFT TO SECONDARY SC STRAIGHT AT T- LODGE PROCEE PROCEED STRA DROP 6 LEARNE	LEARNERS PROCEED TO MSANI RESIDENCE AND PIC D PROCEED TO MOADI RESIDENCE AND PICK UP 4 LE TO ZUNGU RESIDENCE AND PICK UP 3 LEARNERS F TURN RIGHT TO JOIN UNNAMED ROAD PROCEED ST IOIN PR01-2 PROCEED STRAIGHT AT THE CROSS RO/ HOOL AND DROP OFF 9 LEARNERS PROCEED STRAI JUNCTION TURN LEFT TO JOIN UNNAMED ROAD PRO ED STRAIGHT AT T-JUNCTION TURN RIGHT TO JOIN U IGHT AT THE CROSS ROADS TURN RIGHT STILL ON U RS.	CATION TURN L K UP 3 LEARNE SARNERS PROC PROCEED TO M RAIGHT AT T-JU ADS TURN RIGH GHT AT THE CF DCEED AT THE C NNAMED ROAD JNNAMED ROAD	SCHOOL EFT TO JOIN UNNAMED ROAD PROCEED LAMULA RESIDENCE IRS PROCEED STRAIGHT AT T-JUNCTION TURN LEFT TO JOIN EED STRAIGHT AT T-JUNCTION TURN LEFT TO JOIN UNNAMED ZIZI RESIDENCE AND PICK UP 2 LEARNERS PROCEED STRAIGHT INCTION TURN LEFT TO JOIN UNNAMED ROAD PROCEED TO THEN INCTION TURN LEFT TO JOIN UNNAMED ROAD PROCEED TO THEN INCTION TURN LEFT TO JOIN UNNAMED ROAD PROCEED TO DADS TURN RIGHT TO JOIN UNNAMED ROAD PROCEED CROSS ROADS TURN RIGHT TO JOIN UNNAMED ROAD PROCEED PROCEED AT T-JUNCTION TURN RIGHT TO JOIN UNNAMED ROAD D PROCEED TO CLYDESDALE JUNIOR SECONDARY SCHOOL AND E THE SAME ROUTE TO DROP THEM OFF THEIR HOMES.

		Cransport Department: Transport Province of KwaZulu-Natal		GAZETTE LGKZNG49-2023-MAR REGION: ALL
1)	Application Number	er: APP0150542	2)	Gazette Number: LGKZNG49-2023-MAR
3)	Applicant: ZP MBA ID NO. 7701051204 Association: NOT	1085	4)	Applicant Address: MFUNDWENI UMZIMKULU 3297
5)	Existing Licence H ID NO. NOT APPLIC	IoIder: NOT APPLICABLE CABLE	6)	Existing Licence Holder Address: NOT APPLICABLE
7)	Type of application	n: NEW OPERATING LICENCE	8)	Operating Licence Number: NOTAVAILABLE
9)	Vehicle Type: MIN	IBUS	10)	1 X 14 (SEATED) + 0 (STANDING)
11)	Region: UMGUNG	UNDLOVU		
12.1	KWA MBANJWA RE THE VEHICLE STAR PROCEED STRAIG RESIDENCE PROC STRAIGHT PICK UF STRAIGHT TURN LI PROCEED STRAIG	HT TURN RIGHT TO PICK UP 4 LEARNERS AT MIYA RESIDI EED STRAIGHT TURN LEFT TO UNNAMED ROAD PROCEE 9 3 LEARNERS AT MENZIWA RESIDENCE PROCEED STRAI EFT TO R56 PROCEED STRAIGHT PASS MBIZI TUCK SHOF	NI LOCA ENCE P D STRA GHT TU P, PROC AND TU	ONDARY SCHOOL TION WITH 2 LEARNERS TURN RIGHT TO JOIN UNNAMED ROAD ROCEED STRAIGHT TO PICK UP 1 LEARNER AT NOMVALO GHT PICK UP 2 LEARNERS AT ZONDANI RESIDENCE, PROCEED RN LEFT TO PICK UP 3 LEARNERS AT CELE RESIDENCE PROCEED EED STRAIGHT PASS CLYDESDALE JUNIOR SECONDARY SCHOOL RN RIGHT PROCEED STRAIGHT TURN LEFT PROCEED AND REACH

		<b>transport</b> Department: Transport Province of KwaZulu-Natal		GAZETTE LGKZNG49-2023-MAR REGION: ALL
1)	Application Num	<b>ber:</b> APP0150544	2)	Gazette Number: LGKZNG49-2023-MAR
3)	Applicant: VZ DI ID NO. 73052953 Association: NC	93082	4)	Applicant Address: ZOMBANE LOCATION UMZIMKHULU 3297
5)	Existing Licence ID NO. NOT APP	• Holder: NOT APPLICABLE LICABLE	6)	Existing Licence Holder Address: NOT APPLICABLE
7)	Type of applicat	ion: NEW OPERATING LICENCE	8)	Operating Licence Number: NOTAVAILABLE
9)	Vehicle Type: M	INIBUS	10)	1 X 15 (SEATED) + 0 (STANDING)
11)	Region: UMGUN	IGUNDLOVU		
12.1	KWA DLAMINI RI THE VEHICLE ST STRAIGHT TO PI LEARNERS AT M UNNAMED ROAL PROCEED STRA TURN RIGHT PASS SECONDARY SC JUNIOR SECONI STRAIGHT PASS SCHOOL AND DI	CK UP 2 LEARNERS AT MSIYA RESIDENCE PROCEED A IBHELE RESIDENCE PROCEED STRAIGHT PICK UP 2 LE PROCEED STRAIGHT TO PICK UP 3 LEARNERS AT MA IGHT AND PICK UP 1 LEARNER AT NKONZO RESIDENCI JOIN UNNAMED PROCEED STRAIGHT TURN LEFT TO P MOUNTAIN HOME, PROCEED STRAIGHT TURN LIEFT TO P MOUNTAIN HOME, PROCEED STRAIGHT TURN LIEFT PROCE DARY SCHOOL AND DROP OFF 4 LEARNERS TURN LEFT BHOOLA LOCATION PROCEED STRAIGHT TURN LEFT OPOFF 4 LEARNERS.	NE LOCATIO NDD TURN RIG ARNERS AT DLALA RESIE E PROCEED S 2601, PROCEE UNNAMED RG ED STRAIGH JRN TO UNNA TO R56 PROC	DARY SCHOOL N WITH 3 LEARNERS, TURN LEFT TO UNNAMED ROAD PROCEED GHT TO UNNAMED ROAD PROCEED STRAIGHT PICK UP 3 DLAMINI RESIDENCE, PROCEED STRAIGHT TURN RIGHT TO DENCE PROCEED STRAIGHT PASS SINGISI HIGH SCHOOL, STRAIGHT TURN RIGHT TO UNNAMED ROAD PROCEED STRAIGHT 2D STRAIGHT PASS MISSION STATION - EMAUS MISSION PROCEED DAD PROCEED STRAIGHT AND REACH UMZIMKHULU JUNIOR T TURN RIGHT TO UNNAMED ROAD PROCEED STRAIGHT DRC MMED ROAD PROCEED STRAIGHT TURN RIGHT TO R56 PROCEED STRAIGHT AND REACH UNZIMKHULU JUNIOR T TURN RIGHT TO UNNAMED ROAD PROCEED STRAIGHT DRC MMED ROAD PROCEED STRAIGHT TURN RIGHT TO R56 PROCEED SEED STRAIGHT AND REACH CLYDESDALE SENIOR SECONDARY ROUTE TO DROP OFF ALL LEARNERS AT THEIR RESPECTIVE

		<b>transport</b> Department: Transport Province of KwaZulu-Natal		GAZETTE LGKZNG49-2023-MAR REGION: ALL
1)	Application Nur	nber: APP0150545	2)	Gazette Number: LGKZNG49-2023-MAR
3)	Applicant: Z ZU ID NO. 99062409 Association: NO	588086	4)	Applicant Address: MVUBUKAZI A/A UMZIMKHULU 3297
5)	Existing Licence ID NO. NOT APP	e Holder: NOT APPLICABLE PLICABLE	6)	Existing Licence Holder Address: NOT APPLICABLE
7)	Type of applicat	tion: NEW OPERATING LICENCE	8)	Operating Licence Number: NOTAVAILABLE
9)	Vehicle Type: M	INIBUS	10)	1 X 15 (SEATED) + 0 (STANDING)
11)	Region: UMGUN	IGUNDLOVU		
12.1	KWA ZUNGU RE THE VEHICLE S LEARNERS AT M RESIDENCE PR STRAIGHT PICK PROCEED STRA PROCEED STRA PROCEED STRA SENIOR SECON	IQITHI RESIDENCE PROCEED STRAIGHT TURN RIGH DCEED STRAIGHT AND PICK UP 1 LEARNER AT KAISE UP 2 LEARNERS AT MLABA RESIDENCE, PROCEED S IGHT TURN LEFT TO P601-2 PROCEED STRAIGHT TU IGHT AND REACH DRC SENIOR SECONDARY SCHOC NIGHT PASS NOGIXA LODGE PROCEED STRAIGHT TU DARY SCHOOL AND DROP OFF 3 LEARNERS. HOME AND PARK THE VEHICLE WAITING FOR SCHO	BUKAZI AA, TURI T TO UNNAMED E RESIDENCE P STRAIGHT TURN IRN RIGHT TO U DL AND DROP O RN LEFT TO UN	SCHOOL N LEFT TO JOIN UNNAMED ROAD PROCEED STRAIGHT PICK UP 2 ROAD PROCEEED STRAIGHT PICK UP 2 LEARNERS AT NOMVALO ROCEED STRAIGHT TURN LEFT TO UNNAMED ROAD PROCEED I RIGHT TO L5380 PROCEED STRAIGHT TURN RIGHT TO D2426 NNAMED ROAD PROCEED STRAIGHT TURN LEFT UNNAMED ROAD FF 4 LEARNERS PROCEED STRAIGHT TURN RIGHT TO R56 NAMED ROAD PROCEED STRAIGHT AND REACH CLYDESDALE AND I USE THE SAME ROUTE TO DROP OFF ALL LEARNERS AT

		<b>transport</b> Department: Transport Province of KwaZulu-Natal		<b>GAZETTE</b> LGKZNG49-2023-MAR REGION: ALL
1)	Application Num	iber: APP0150546	2)	Gazette Number: LGKZNG49-2023-MAR
3)	Applicant: M ZW ID NO. 76040660 Association: NC	25083	4)	Applicant Address: P O BOX 120 UMZIMKHULU 3297
5)	Existing Licence ID NO. NOT APP	Holder: NOT APPLICABLE LICABLE	6)	Existing Licence Holder Address: NOT APPLICABLE
7)	Type of applicat	ion: NEW OPERATING LICENCE	8)	Operating Licence Number: NOTAVAILABLE
9)	Vehicle Type: M	NIBUS	10)	1 X 15 (SEATED) + 0 (STANDING)
11)	Region: UMGUN	GUNDLOVU		
12.1	ZWEZWE RESID THE VEHICLE ST PICK 4 LEARNEF LEARNERS PRO TURN RIGHT TO AND PICK UP 2 L RIGHT AND PICK SCHOOL PROCE JUNIOR SECONI PASS R56 PROC THEN I GO BACK	IS AT RADEBE RESIDENCE PROCEED STRAIGHT TURN CEED AT DLOMO RESIDENCE PROCEED STRAIGHT AND JOIN UNNAMED ROAD PROCEED STRAIGHT AND PICK EARNERS AT TSHOMELA RESIDENCE PROCEED STRA UP 2 LEARNERS AT DLOMO RESIDENCE PROCEED ST ED STRAIGHT PASS UMZIMKHULU HOSPITAL PROCEED ARY SCHOOL AND DROP OFF 8 LEARNERS PROCEED EED STRAIGHT TILL I REACH VUMAZONKE JUNIOR PRI	PROCEED STI I LEFT TO JOII ID PICK UP 2 L (UP 1 LEARNIE NIGHT PICK UP TRAIGHT TUR ID STRAIGHT TU STRAIGHT TU IMARY SCHOO	RAIGHT TURN RIGHT TO JOIN UNNAMED ROAD PROCEED AND N UNNAMED ROAD PROCEED STRAIGHT AND PICK UP 3 LEARNERS AT NTSHANGASE RESIDENCE PROCEED STRAIGHT FR AT LANGA RESIDENCE PROCEED STRAIGHT TURN LEFT TO >1 LEARNER AT MUTHWA RESIDENCE PROCEED STRAIGHT TURN N LEFT TO JOIN P749 PROCEED STRAIGHT PASS NYENYEZI SP PASS P601-2 PROCEED STRAIGHT TILL I REACH UMZIMKHULU JRN RIGHT PROCEED STRAIGHT TURN LEFT PROCEED STRAIGHT DL AND DROP OFF 7 LEARNERS. I USE THE SAME ROUTE IN THE AFTERNOON WHEN PICKING

	transport Department: Transport Province of KwaZulu-Natal		GAZETTE LGKZNG49-2023-MAR REGION: ALL
1)	Application Number: APP0150573	2)	Gazette Number: LGKZNG49-2023-MAR
3)	Applicant: TM MNGUNI ID NO. 8406215735086 Association: NOT AVAILABLE	4)	Applicant Address: NDZELU LOCATION UMZIMKHULU 3297
5)	Existing Licence Holder: NOT APPLICABLE ID NO. NOT APPLICABLE	6)	Existing Licence Holder Address: NOT APPLICABLE
7)	Type of application: NEW OPERATING LICENCE	8)	Operating Licence Number: NOTAVAILABLE
9)	Vehicle Type: MINIBUS	10)	1 X 15 (SEATED) + 0 (STANDING)
11)	Region: UMGUNGUNDLOVU		
12.1	KZPRERC2904536 - SCHOLARS AND THEIR PERSONAL EFFECTS: MNGUNI RESIDENCE, NDZEKU LOCATION TO DRC JUNIOR SECONE THE VEHICLE START AT HOME AT MNGUNI RESIDENCE, NDZEKU L 2 LEARNERS AT MAKHANYA RESIDENCE PROCEED STRAIGHT TUR UP 3 LEARNERS AT MJOLI RESIDENCE PROCEED THEN TURN LEFT RIGHT TO JOIN UNNAMED ROAD PROCEED STRAIGHT TURN LEFT STRAIGHT TO JOIN UNNAMED ROAD PROCEED STRAIGHT TURN LEFT STRAIGHT TO JOIN UNNAMED ROAD PROCEED STRAIGHT TILL I RE THEN GO BACK TO PARK THE VEHICLE AND WAIT FOR SCHOOL DE UP FROM SCHOOL TO DROP THEM OFF AT THEIR HOMES.	OCATION PROCE RN RIGHT AND PIO T AND PICK UP 4 TO JOIN 15381 PF EACH DRC JUNIO	CK UP 3 LEARNERS AT MTOLO RESIDENCE PROCEED THEN PICK LEARNERS AT MADZIBA RESIDENCE PROCEED STRAIGHT TURN ROCEED STRAIGHT TURN RIGHT TO JOIN D2426 PROCEED R SECONDARY SCHOOL AND DROP OFF ALL LEARNERS.

		<b>transport</b> Department: Transport Province of KwaZulu-Natal		<b>GAZETTE</b> LGKZNG49-2023-MAR REGION: ALL
1)	Application Nun	<b>iber:</b> APP0150575	2)	Gazette Number: LGKZNG49-2023-MAR
3)	Applicant: TA SI ID NO. 65031758 Association: NC	384086	4)	Applicant Address: EMFUNDWENI LOCATION UMZIMKHULU 3297
5)	Existing Licence ID NO. NOT APF	e Holder: NOT APPLICABLE LICABLE	6)	Existing Licence Holder Address: NOT APPLICABLE
7)	Type of applicat	ion: NEW OPERATING LICENCE	8)	Operating Licence Number: NOTAVAILABLE
9)	Vehicle Type: M	INIBUS	10)	1 X 15 (SEATED) + 0 (STANDING)
11)	Region: UMGUN	IGUNDLOVU		
12.1	KZPRERC2904487 - SCHOLARS AND THEIR PERSONAL EFFECTS: SKHOSANA RESIDENCE, EMFUNDWENI LOCATION TO IBISI JUNIOR SECONDARY SCHOOL THE VEHICLE START AT HOME AT SKHOSANA RESIDENCE, EMFUNDWENI LOCATION PROCEED STRAIGHT TO JOIN UNNAMED ROAD PROCEED AND PICK UP 2 LEARNERS AT MAKHAYE RESIDENCE PROCEED STRAIGHT TURN LEFT AND PICK UP 3 LEARNERS AT KHESWA RESIDENCE PROCEED STRAIGHT AND PICK UP 2 LEARNERS AT MBIKO RESIDENCE PROCEED STRAIGHT TURN LEFT AND PICK UP 4 LEARNERS AT GECE RESIDENCE PROCEED STRAIGHT AND PICK UP 1 LEARNERS AT MBIKO RESIDENCE PROCEED STRAIGHT TURN LEFT AND PICK UP 4 LEARNERS AT GECE RESIDENCE PROCEED STRAIGHT AND PICK UP 1 LEARNER AT MTOLO RESIDENCE PROCEED STRAIGHT TURN LEFT AND PICK UP 4 LEARNERS AT GECE RESIDENCE PROCEED STRAIGHT AND PICK UP 1 LEARNER AT MTOLO RESIDENCE PROCEED STRAIGHT PASS EMFUNDWENI PRIMARY SCHOOL PROCEED STRAIGHT TURN RIGHT TO JOIN R56 PROCEED STRAIGHT PASS MZAMO STORE PROCEED STRAIGHT TO JOIN UNNAMED ROAD PROCEED STRAIGHT TURN LEFT PROCEED STRAIGHT TILL I REACH IBISI JUNIOR SECONDARY SCHOOL AND DROP OFF ALL LEARNERS. THEN GO BACK TO PARK THE VEHICLE AND WAIT FOR SCHOOL DEPARTURE AND I USE THE SAME ROUTE IN THE AFTERNOON WHEN PICKING THEM UP FROM SCHOOL TO DROP THEM OFF AT THEIR HOMES.			

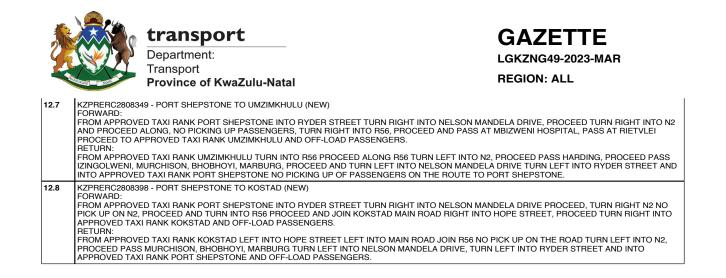
		<b>transport</b> Department: Transport Province of KwaZulu-Natal		GAZETTE LGKZNG49-2023-MAR REGION: ALL
1)	Application Nun	nber: APP0150579	2)	Gazette Number: LGKZNG49-2023-MAR
3)	Applicant: IN SC ID NO. 96112756 Association: NC	52084	4)	Applicant Address: MVUBUKAZI LOCATION UMZIMKHULU 3297
5)	Existing Licence ID NO. NOT APP	• Holder: NOT APPLICABLE LICABLE	6)	Existing Licence Holder Address: NOT APPLICABLE
7)	Type of applicat	ion: NEW OPERATING LICENCE	8)	Operating Licence Number: NOTAVAILABLE
9)	Vehicle Type: M	INIBUS	10)	1 X 15 (SEATED) + 0 (STANDING)
11)	Region: UMGUN	IGUNDLOVU		
12.1	KZPRERC2904781 - SCHOLARS AND THEIR PERSONAL EFFECTS: SOSIBO RESIDENCE, MVUBUKAZI LOCATION TO VUMAZONKE JUNIOR SECONDARY SCHOOL THE VEHICLE START AT HOME AT SOSIBO RESIDENCE, MVUBUKAZI LOCATION WITH 3 LEARNERS PROCEED STRAIGHT TURN RIGHT TO JOIN UNNAMED ROAD PROCEED STRAIGHT AND PICK UP 2 LEARNERS AT BASE RESIDENCE PROCEED STRAIGHT PICK UP 3 LEARNERS AT PHUNGULA RESIDENCE PROCEED STRAIGHT AND PICK UP 3 LEARNERS AT NTANZI RESIDENCE PROCEED STRAIGHT TO JOIN UNNAMED ROAD PROCEED THEN JOIN 15380 PROCEED STRAIGHT AND PICK UP 4 LEARNERS AT NUBA RESIDENCE PROCEED STRAIGHT TO JOIN DA426 PROCEED STRAIGHT TURN RIGHT PROCEED STRAIGHT TO JOIN UNNAMED ROAD PROCEED STRAIGHT TILL I REACH UMZIMKHULU JUNIOR SECONDARY SCHOOL AND DROP OFF 8 LEARNERS PROCEED STRAIGHT TO JOIN UNNAMED ROAD PROCEED STRAIGHT THE CROSS ROADS TURN LEFT TO JOIN R55 PROCEED STRAIGHT TILL I VUMAZONKE JUNIOR SECONDARY SCHOOL AND DROP OFF 7 LEARNERS. THEN GO BACK TO PARK THE VEHICLE AND WAIT FOR SCHOOL DEPARTURE AND I USE THE SAME ROUTE IN THE AFTERNOON WHEN PICKING THEM UP FROM SCHOOL TO DROP THEM OFF AT THEIR HOMES.			

		<b>transport</b> Department: Transport Province of KwaZulu-Natal		GAZETTE LGKZNG49-2023-MAR REGION: ALL
1)	Application Nun	<b>1ber:</b> APP0150585	2)	Gazette Number: LGKZNG49-2023-MAR
3)	Applicant: ES M ID NO. 52020262 Association: NC	292083	4)	Applicant Address: TEEKLOOF LOCATION UMZUMKULU
5)	Existing Licence ID NO. NOT APF	e Holder: NOT APPLICABLE LICABLE	6)	3297 Existing Licence Holder Address: NOT APPLICABLE
7)	Type of applicat	ion: NEW OPERATING LICENCE	8)	Operating Licence Number: NOTAVAILABLE
9)	Vehicle Type: M	INIBUS	10)	1 X 15 (SEATED) + 0 (STANDING)
11)	Region: UMGUN	IGUNDLOVU		
12.1	1 KZPRERC2904585 - SCHOLARS AND THEIR PERSONAL EFFECTS: KWA MBANJWA RESIDENCE, TEEKLOOF LOCATION TO DRC JUNIOR SECONDARY SCHOOL THE VEHICLE STARTS AT HOME KWA MBANJWA RESIDENCE AT TEEKLOOF LOCATION TURN LEFT TO UNNAMED ROAD THEN PROCEED STRAIGHT T PICK UP 3 LEARNERS AT MKHULISI RESIDENCE PROCEED STRAIGHT TURN LEFT TO UNNAMED ROAD PROCEED STRAIGHT PICK UP 2 LEARNERS AT CELE RESIDENCE PROCEED STRAIGHT PICK UP 4 LEARNERS AT MBANJWA RESIDENCE, TURN LEFT TO UNNAMED ROAD PROCEED STRAIGHT PICK UP 2 LEARNERS AT CELE RESIDENCE PROCEED STRAIGHT PICK UP 4 LEARNERS AT MBANJWA RESIDENCE, TURN LEFT TO UNNAMED ROAD PROCEED STRAIGHT PICK UP 2 LEARNERS AT MTOBENI RESIDENCE PROCEED AND PICK UP 3 LEARNERS AT MAGWAZA RESIDENCE PROCEED STRAIGHT TURN RIGHT TO PICK 3 LEARNERS AT MTOBENI RESIDENCE PROCEED ASS LILZWANDILE COMMUNITY HALL TURN RIGHT TO UNNAMED ROAD PROCEED STRAIGHT TURN LEFT TO UNNAMED ROAD PROCEED AND REACH DRC JUNIOR SECONDARY SCHOOL AND DROP OFF ALL LEARNERS. I THE RETURN HOME AND PARK THE VEHICLE WAITING FOR SCHOOL DEPARTURE AND I USE THE SAME ROUTE TO DROP OFF ALL THE LEARNERS AT THEIR RESPECTIVE HOMES.			

		<b>transport</b> Department: Transport Province of KwaZulu-Natal		GAZETTE LGKZNG49-2023-MAR REGION: ALL
1)	Application Nun	nber: APP0151086	2)	Gazette Number: LGKZNG49-2023-MAR
3)	Applicant: GT M ID NO. 58042657 Association: NC	782086	4)	Applicant Address: P.O BOX 1664 PORTSHEPSTONE KWAZULU-NATAL
				4240
5)	Existing Licence ID NO. NOT APF	Holder: NOT APPLICABLE LICABLE	6)	Existing Licence Holder Address: NOT APPLICABLE
7)	Type of applicat	ion: NEW OPERATING LICENCE	8)	Operating Licence Number: NOTAVAILABLE
9)	Vehicle Type: M	ETERED TAXI	10)	1 X 0-8 (SEATED) + 0 (STANDING)
11)	Region: UGU-O	GWINI		
12.1	KZPRERC2841473 - FROM PORT SHEPSTONE CBD TO POINTS WITHIN THE RADIUS OF 50KM AND RETURN.			

×		<i>tuonan o ut</i>		0 A 7 F T F
2		transport		GAZETTE
9		Department: Transport		LGKZNG49-2023-MAR
-	ALL	Province of KwaZulu-Natal		REGION: ALL
1)	Application Nur	nber: APP0151119	2)	Gazette Number: LGKZNG49-2023-MAR
3)	Applicant: ABC		4)	Applicant Address:
	ID NO. 7505125 Association: ZA	MUKUKHANYA TAXI OWNERS ASSOCIATION		P.O BOX 12449 MURCHISON
5)	Existing Licenc	e Holder: NOT APPLICABLE	6)	4250 Existing Licence Holder Address:
5)	ID NO. NOT APP		6)	NOT APPLICABLE
7)			8)	Operating Licence Number: NOTAVAILABLE
9)	Vehicle Type: M Region: UGU-O		10)	1 X 15 (SEATED) + 0 (STANDING)
11) 12.1		62 - MURCHISON (REHOBOTH) TO PORT SHEPSTONE		
12.1				RIGHT INTO D412 ESPERANZER DRIVE PICK AND DROP TO
	REHOBOTH ANI ALONG THE WA AND TURN PRO RYDER STREET CROSS R102 AN MANDELA DRIV DESCRIBED.	D RETURN BACK INTO MAIN HARDING ROAD PROCEED T Y TURN RIGHT INTO RYDER STREET ANOTHER RIGHT IN CEED TO PASS MARBURG AND TURN LEFT INTO NELSON ANOTHER RIGHT INTO DENNIS SHEPSTONE ROAD AND ID TURN LEFT INTO SINCLAIR ROAD PICK AND DROP INTO E THEN RIGHT INTO RYDER STREET PROCEED INTO POP	) Marbur To Dennis I Mandela Left Into ) oribi Pl	G AND TURN LEFT INTO NELSON MANDELA DRIVE PICK AND DROP S SHEPSTONE ROAD AND LEFT INTO CORNER STREET PROCEED O DRIVE PICK AND DROP ALONG THE WAY TURN RIGHT INTO CORNER STREET PROCEED AND TURN RIGHT INTO BAZLEY AZA THEN PROCEED INTO AIKEN STREET TURN LEFT ON NELSON ONE TAXI RANK AND RETURN BACK USING THE SAME ROUTES AS
12.2		11 - MURCHISON (ORIBI FLATS) TO PORT SHEPSTONE		
		SON TAXI RANK TURN LEFT INTO MAIN HARDING ROAD AI URN AND TURN LEFT INTO MAIN HARDING ROAD PROCE		EFT INTO P262 ORIBI FLATS PICK AND DROP PROCEED TO IDWALA RBURG TURN LEFT TO NELSON MANDELA DRIVE.
12.3	KZPRERC27171	60 - MURCHISON (MADAKANE) TO PORT SHEPSTONE		
	WAY AND RETU DRIVE PICK ANI STREET PROCE PROCEED INTO RANK AND RET	IRN BACK INTO HARDING MAIN ROAD TURN RIGHT PROC D DROP ALONG THE WAY TURN RIGHT INTO RYDER STRE ECD AND TURN RIGHT INTO BAZLEY CROSS R102 AND TU AIKEN STREET TURN LEFT ON NELSON MANDELA DRIVE URN BACK USING THE SAME ROUTES AS DESCRIBED.	EED INTO I EET ANOTH RN LEFT IN	TINTO D1098 INTO MADAKANE AREA PICK AND DROP ALONG THE WARBURG PICK AND DROP, TURN LEFT INTO NELSON MANDELA IER RIGHT INTO DENNIS SHEPSTONE ROAD LEFT INTO CORNER ITO SINCLAIR ROAD PICK AND DROP INTO ORIBI PLAZA THEN IHT IN RYDER STREET PROCEED INTO PORT SHEPSTONE TAXI
12.4		09 - MURCHISON (JESUS) TO PORT SHEPSTONE		
	AND DROP INTO PICK AND DROP STREET PROCE PROCEED INTO	) SASTI ROAD AND TURN LEFT INTO DAIRY ROAD CROSS P ALONG THE WAY TURN RIGHT INTO RYDER STREET AN EED AND TURN RIGHT INTO BAZLEY CROSS R102 AND TU	P464 INTO OTHER RIC RN LEFT IN	EFT INTO KWANGWABE PROCEEDING INTO JESUS LOCATION PICK O PROTEA ROAD THEN TURN LEFT INTO NELSON MANDELA DRIVE SHT INTO DENNIS SHEPSTONE ROAD AND LEFT INTO CORNER ITO SINCLAIR ROAD PICK AND DROP INTO ORIBI PLAZA THEN IHT INTO RYDER STREET PROCEED INTO PORT SHEPSTONE TAXI
12.5	KZPRERC27172	58 - MURCHISON TO (MBOTSHA) TO PORT SHEPSTONE (/	LTERNAT	VE)
	PASSING MGAN DROP ALONG T PROCEED AND INTO AIKEN STR	IKA AND TURN BACK INTO MAIN HARDING ROAD PROCEE HE WAY TURN RIGHT INTO RYDER STREET ANOTHER RIC TURN RIGHT INTO BAZLEY CROSS R102 AND TURN LEFT	D INTO MA GHT INTO I INTO SINC	AIGHT INTO D1014 PICK AND DROP PROCEED INTO MBOTSHA RBURG TURN LEFT INTO NELSON MANDELA DRIVE AND PICK AND DENNIS SHEPSTONE ROAD AND LEFT INTO CORNER STREET LAIR ROAD PICK AND DROP INTO ORIBI PLAZA THEN PROCEED YDER STREET PROCEED INTO PORT SHEPSTONE TAXI RANK AND
12.6	KZPRERC27173	07 - MURCHISON TO IZINGOLWENI		
	INTO IZINGOLW	ENI AND RIGHT P284 IZINGOLWENI TAXI RANK. RETURN I		LONG MAIN HARDING ROAD DROP ALONG THE WAY TURN LEFT I NO PASSENGER USING THE SAME ROUTES AS DESCRIBED.
12.7	KZPRERC27173	56 - MURCHISON TO PORT SHEPSTONE		
	MASHEMBENI, ( MANDELA DRIV INTO CORNER S PLAZA THEN PF	GANYAZA, NDUNENI, NOBAMBA, JOJI, ABC, NGWABE, NYE E PICK AND DROP ALONG THE WAY TURN RIGHT INTO R STREET PROCEED AND TURN RIGHT INTO BAZLEY CROS: IOCEED INTO AIKEN STREET TURN LEFT ON NELSON MA URN BACK USING THE SAME ROUTES AS DESCRIBED	NYEZI, ME DER STRE S R102 ANI	ROP MAVESHE, CROSS ROADS, NKONKA, KWASTHOLE, KING, RLEWOOD, MARBURG PROCEED ALONG TURN LEFT INTO NELSON EET ANOTHER RIGHT INTO DENNIS SHEPSTONE ROAD AND LEFT D TURN LEFT INTO SINCLAIR ROAD PICK AND DROP INTO ORIBI IVE THEN RIGHT INTO RYDER STREET PORT SHEPSTONE TAXI
12.8	KZPRERC27174	05 - MURCHISON (ILLOVO MILLS) TO PORT SHEPSTONE		
	PROCEED INTO PROCEED INTO STREET ANOTH AND TURN LEF	ILLOVO MILLS AND TURN LEFT INTO PELICAN ROAD AND REYNOLDS STREET AND TURN RIGHT INTO NELSON MA IER RIGHT INTO DENNIS SHEPSTONE ROAD AND LEFT IN	) TURN RIG NDELA DR TO CORNE A THEN PR	ARBURG PICK AND DROP TURN LEFT INTO LEFT INTO P464 HT INTO ALBERSVILLE ROAD AND LEFT INTO MEMORIAL ROAD IVE PICK AND DROP ALONG THE WAY TURN RIGHT INTO RYDER R STREET PROCEED AND TURN RIGHT INTO BAZLEY CROSS R102 IOCEED INTO AIKEN STREET TURN LEFT INTO -NELSON MANDELA RANK AND RETURN BACK USING THE SAME ROUTES AS
12.9	KZPRERC27174	54 - MURCHISON (MKHOLOMBE) TO PORT SHEPSTONE		
	ROAD INTO PAL TURN LEFT INT SHEPSTONE RO PICK AND DROP	M ROAD (MERLEWOOD) AND TURN RIGHT (UNKNOWN R O NELSON MANDELA DRIVE PICK AND DROP ALONG THE DAD AND LEFT INTO CORNER STREET PROCEED AND TU	oad) bacł Way turi Rn Right I Turn Lef	EFT INTO MKHOLOMBE RETURN BACK INTO CROSS MAIN HARDING K INTO MAIN HARDING ROAD PROCEED TO PASS MARBURG AND N RIGHT INTO RYDER STREET ANOTHER RIGHT INTO DENNIS INTO BAZLEY CROSS R102 AND TURN LEFT INTO SINCLAIR ROAD T ON NELSON MANDELA DRIVE THEN RIGHT INTO RYDER STREET IE ROUTES AS DESCRIBED.

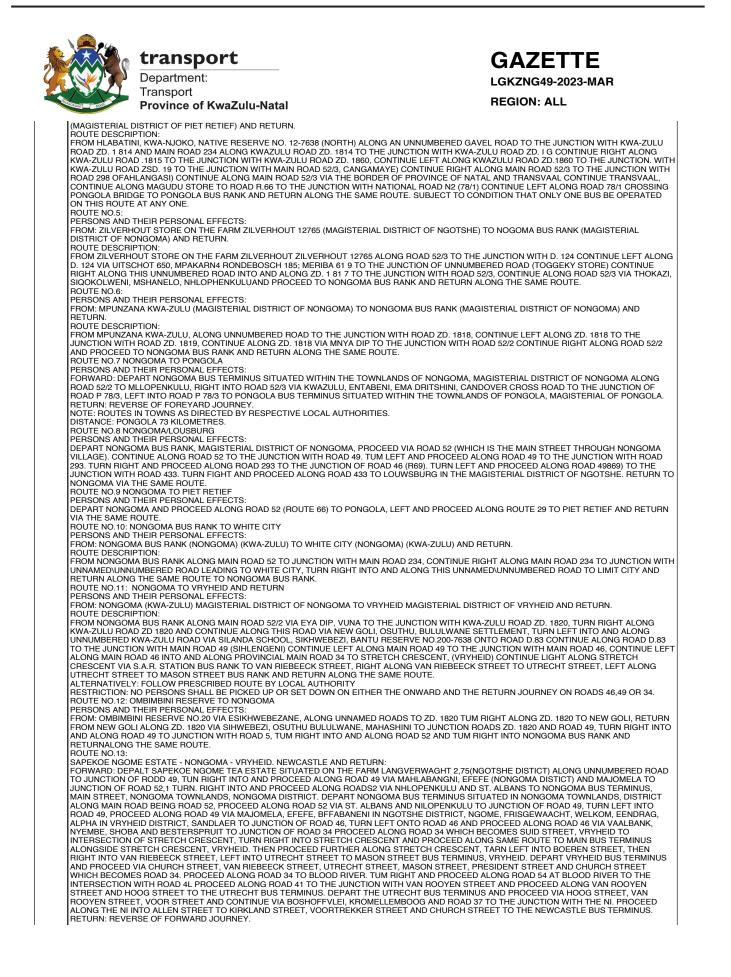
		transport		GAZETTE
2		Department:		LGKZNG49-2023-MAR
		Transport		
	Salar Salar	Province of KwaZulu-Natal		REGION: ALL
1)	Application Nun	nber: APP0151157	2)	Gazette Number: LGKZNG49-2023-MAR
3)	Applicant: ABCI ID NO. 75051255		4)	Applicant Address: P.O BOX 12449
		MOKUHLE TAXI ASSSOCIATION (PORT SHEPS)		MURCHISON
5)	Existing Licence	Holder: NOT APPLICABLE	6)	4250 Existing Licence Holder Address:
3,	ID NO. NOT APP		0)	NOT APPLICABLE
7)	Type of applicat	ion: NEW OPERATING LICENCE	8)	Operating Licence Number: NOTAVAILABLE
9)	Vehicle Type: M		10)	1 X 15 (SEATED) + 0 (STANDING)
11)	Region: UGU-O			
12.1	FORWARD ROU		OTOFFT	
	INTO REYNOLDS	S STREET PROCCED AND TURN LEFT INTO CONNER STREE	F, PROC	TURN LEFT INTO DENIS SHEPSTONE STREET AND TURN RIGHT EED AND TURN RIGHT INTO AIKEN STREET JOIN R102 NORTH,
	AMANZIMTOTI A	ND TURN LEFT INTO M4, PROCEED ALONG N2 AND TURN LE	FT INTC	EED ALONG AND PASS SCOTTBURGH, PASS UMKOMAAS, PASS M4 OR TURN LEFT INTO JOINER ROAD, PROCEED AND OFF-LOAD
	ALONG M4 AND			INTO HIMALAYA ROAD AND TURN LEFT JOIN M4 PROCEED DR PIXLEY KASEME) AND JOIN BROOK STREET, PROCEED TO
	RETURN ROUTE			
	STREET AND TU	RN RIGHT INTO SMITH STREET (ANTON LEMBEDE) PROCEE	D TURN	ET (DR PIXLEY KASEME) AND PROCEED TURN RIGHT INTO BROAD LEFT TO M4 SOUTH PROCEED AND JOIN N2 SOUTH, PROCEED
				HIBBERDENE PROCEED ALONG R102 TURN RIGHT INTO AIKEN RN LEFT INTO DENIS SHEPSTONE TURN RIGHT INTO RYDER
	STREET, PROCE	ED TO APPROVED TAXI RANK PORT SHEPSTONE. NO PICK		
12.2	FORWARD ROU			
	IZINGOLWENI, H			) AND TURN RIGHT INTO N2, PROCEED ALONG PASS 'SOLO, MT FRERE PROCEED TO UMTATA INTO MADEIRA STREET
	RIGHT INTO UM RETURN:	TATA TAXI RANK.		
		D TAXI RANK IN UMTATA TURN LEFT INTO MADEIRA STREE MT AYLIFF, KOKSTAD, HARDING, IZINGOLWENI, MURCHIST		RIGHT INTO N2 PROCEED ALONG N2 PASS MOUNT FRERE, OYI AND PROCEED, TURN LETT INTO MANDELA DRIVE, PROCEED
	AND TURN LEFT	INTO RYDER STREET INTO APPROVED TAXI RANK IN PORT		
12.3	FORWARD ROU			
	INTO REYNOLDS	S STREET, TURN LEFT INTO CONNOR STREET TURN RIGHT	NTO AIK	ET TURN LEFT INTO DENIS SHEPSTON STREET AND TURN RIGHT EN STREET, TURN LEFT INTO R102 PROCEED AND TURN RIGHT
		ED AND TURN LEFT INTO R603, PROCEED AND TURN RIGHT ROCEED INTO HARROW ROAD, ANDERSON STREET TO WAN		
				RG PROCEED TO N3, PROCEED TO PIETERMARITZBURG ALONG
	TURN RIGHT INT	O AIKEN STREET TURN LEFT INTO CONNOR STREET RIGHT	INTO R	LONG AND TURN LEFT INTO R102 PASS HIBBERDENE, PROCEED EYNOLDS STREET LEFT INTO DENIS SHEPSTONE STREET RIGHT
10.4	-	REET PROCEED TO APPROVED TAXI RANK IN PORT SHEPS	FONE AN	ID OFF-LOAD.
12.4	FORWARD ROU			
	TURN RIGHT INT	O WOOLY STREET AND TURN LEFT INTO CONNOR STREET	AND TU	ET TURN LEFT INTO DENIS SHEPSTONE STREET, PROCEED AND RN RIGHT INTO AIKEN STREET, PROCEED TURN LEFT INTO R102,
	TURN RIGHT INT	TORN RIGHT INTO N2 NORTH PROCEED AND TORN LEFT ISE TO APPROVED TAXI RANK AT UMZINTO.	ZELA RO	DAD, PROCEED ALONG, PASS EMALANGENI, PROCEED STRAIGHT
				), PROCEED ALONG INTO SEZELA ROAD, TURN RIGHT INTO N2
				I R102 TURN RIGHT INTO AIKEN STREET AND TURN LEFT INTO IEPSTONE STREET TURN RIGHT INTO RYDER STREET STRAIGHT
12.5		D TAXI RANK IN PORT SHEPSTONE AND OFF-LOAD.		
12.5	FORWARD:			
	QUALITY STREE	T, PROCEED TURN RIGHT INTO OSCAR NERO STREET AND	TURN L	HT INTO NELSON MANDELA DRIVE, PROCEED TURN LEFT INTO EFT N2, PROCEED ALONG R61 NO PICK UP ON THE ROAD, PASS
	HOSPITAL PROC	COCEED AND APSS AT NHLEZI, FLAGSTAFF, PLANGWENI, N CEED, TURN LEFT INTO APPROVED TAXI RANK LUSIKISIKI.	KONZO,	MAGWAMBU, PHAMATHOU, THANDATHO, SAINT ELIZABETH
				ROAD, PROCEED ALONG R61 NO PICK UP AT FLAGSTAFF, BIZANA,
	LEFT INTO R620	, PASS MARGATE, PASS SHELLY BEACH TURN LEFT INTO R	103 IZOT	D, TONGASI, SOUTH BROOM TURN RIGHT INTO ALFODAVE TURN SHA ROAD TURN RIGHT INTO R61 PROCEED AND TURN LEFT INTO
		URN RIGHT INTO OSCAR NERO STREET TURN LEFT INTO Q I INTO RYDER STREET INTO APPROVED TAXI RANK PORT SH		STREET, TURN RIGHT INTO NELSON MANDELA DRIVE, PROCEED NE AND OFF-LOAD.
10.6		ERE IS NO PICK UP IN MARGATE ON ROUTE FROM LUSIKISIK	(I.	
12.6	FORWARD:	51 - PORT SHEPSTONE TO BIZANA (NEW)		
	QUALITY STREE	T AND RIGHT INTO NELSON MANDELA DRIVE, PROCEED TU	RN LEFT	INTO NELSON MANDELA DRIVE, PROCEED TURN LEFT INTO INTO QUALITY STREET AND RIGHT INTO OSCAR NERO STREET,
	REDOUBT, PELE	) N2, PROCEED AND TURN RIGHT INTO R61 NO PICK UP OF PELE, PROCEED ALONG R61 AND LEFT INTO APPROVED TA		GERS ON THE ROUTE, PROCEED ALONG R61 PASS SEA VIEW, K IN BIZANA AND OFF-LOAD.
				JP PASSENGERS BEFORE REACHING PORT SHEPSTONE TAXI
		) N2 PROCEED TURN RIGHT INTO OSCAR NERO STREET AN LA DRIVE AND TURN LEFT INTO RYDER STREET AND INTO /		



2		transport Department:		GAZETTE
4		Transport Province of KwaZulu-Natal		REGION: ALL
1)	Application Nun	nber: APP0151158	2)	Gazette Number: LGKZNG49-2023-MAR
3)	Applicant: ABCI ID NO. 75051255 Association: ZA		4)	Applicant Address: P.O BOX 12449 MURCHISON 4250
5)	Existing Licence ID NO. NOT APF	e Holder: NOT APPLICABLE PLICABLE	6)	Existing Licence Holder Address: NOT APPLICABLE
7)	Type of applicat	ion: NEW OPERATING LICENCE	8)	Operating Licence Number: NOTAVAILABLE
9)	Vehicle Type: M	INIBUS	10)	1 X 15 (SEATED) + 0 (STANDING)
11)	Region: UGU-O	GWINI		
12.1	FORWARD ROU FROM APPROVE INTO REYNOLDS PROCEED ALON AMANZIMTOTI A AT ISIPINGO, RE ALONG M4 AND RANK 61A ON BI RETURN ROUTE FROM APPROVE STREET AND TU ALONG N2 PASS STREET LEFT IN	ED TAXI RANK PORT SHEPSTONE PROCEED ALONG RYDER S STREET PROCCED AND TURN LEFT INTO CONNER STREE' IG R102 AFTER MHLUNGWA BRIDGE TURN RIGHT TO JOIN N IND TURN LEFT INTO M4, PROCEED ALONG N2 AND TURN LE EUNION, MEGA CITY, WEMA AND PROCEED ALONG ANF TUR CROSS SMITH (ANTON LEMBEDE STREET), CROSS WEST S' ROOK STREET OFF-LOAD PASSENGERS.  ET TAXI RANK 61A BROOK STREET PROCEED AND JOIN WES I'RN RIGHT INTO SMITH STREET (ANTON LEMBEDE) PROCEE S UMTHWALUME, PROCEED TURN LEFT INTO R102, PROCEE S UMTHWALUME, PROCEED TURN LEFT INTO R102, PROCEE I'D CONNOR STREET AND TURN RIGHT INTO REYNOLD ST	T, PROC 2, PROC EFT INTC N RIGHT TREET (I ST STRE D TURN D PASS REET TU	DR PIXLEY KASEME) AND JOIN BROOK STREET, PROCEED TO ET (DR PIXLEY KASEME) AND PROCEED TURN RIGHT INTO BROAD LEFT TO M4 SOUTH PROCEED AND JOIN N2 SOUTH, PROCEED HIBBERDENE PROCEED ALONG R102 TURN RIGHT INTO AIKEN RN LEFT INTO DENIS SHEPSTONE TURN RIGHT INTO RYDER
12.2	,	EED TO APPROVED TAXI RANK PORT SHEPSTONE. NO PICK 55 - PORT SHEPSTONE TO UMTATA	-UPS ON	I THE ROAD BEFORE DESTINATION.
	FORWARD ROU FROM PORT SH IZINGOLWENI, H RIGHT INTO UM RETURN: FROM APPROVE TSOLO, QUMBU	TE: EPSTONE TAXI RANK TURN RIGHT INTO MANDELA DRIVE, PI IARDING, LEFT INTO N2 PASS KOKSTAD, PASS MT AYLIFF, Q TATA TAXI RANK. ED TAXI RANK IN UMTATA TURN LEFT INTO MADEIRA STREE	UMBU, T T TURN ON, BOE	SOLO, MT FRERE PROCEED TO UMTATA INTO MADEIRA STREET RIGHT INTO N2 PROCEED ALONG N2 PASS MOUNT FRERE, OYI AND PROCEED, TURN LETT INTO MANDELA DRIVE, PROCEED
12.3	KZPRERC280810 FORWARD ROU	04 - PORT SHEPSTONE TO JOHANNESBURG TE:		
	INTO REYNOLDS INTO N2 PROCE VOSLOORUS, PI RETURN: FROM APPROVE N3 AND TURN R TURN RIGHT INT	S STREET, TURN LEFT INTO CONNOR STREET TURN RIGHT ED AND TURN LEFT INTO R603, PROCEED AND TURN RIGHT ROCEED INTO HARROW ROAD, ANDERSON STREET TO WAN ED TAXI RANK IN WANDERERS STREET TAXI RANK IN JOHAN IGHT INTO R603 TO UMBUMBULU TURN RIGHT INTO N2, PRC	INTO AIK INTO N INESBUR INESBUR INESBUR	S STREET INTO TAXI RANK IN JOHANNESBURG. RG PROCEED TO N3, PROCEED TO PIETERMARITZBURG ALONG LONG AND TURN LEFT INTO R102 PASS HIBBERDENE, PROCEED EYNOLDS STREET LEFT INTO DENIS SHEPSTONE STREET RIGHT
12.4	KZPRERC28081	53 - PORT SHEPSTONE TO UMZINTO		
	TURN RIGHT INT PROCEED AND TURN RIGHT INT RETURN:	ED TAXI RANK IN PORT SHEPSTONE PROCEED ALONG RYDE TO WOOLY STREET AND TURN LEFT INTO CONNOR STREET TURN RIGHT INTO N2 NORTH PROCEED AND TURN LEFT ISE TO APPROVED TAXI RANK AT UMZINTO.	AND TU ZELA RO	ET TURN LEFT INTO DENIS SHEPSTONE STREET, PROCEED AND RN RIGHT INTO AIKEN STREET, PROCEED TURN LEFT INTO R102, DAD, PROCEED ALONG, PASS EMALANGENI, PROCEED STRAIGHT
	SOUTH PROCEE	ED AND PASS EFAFA, MTHWALUME, HIBBERDENE, PROCEED	) ALONG	, PROCEED ALONG INTO SEZELA ROAD, TURN RIGHT INTO N2 R102 TURN RIGHT INTO AIKEN STREET AND TURN LEFT INTO IEPSTONE STREET TURN RIGHT INTO RYDER STREET STRAIGHT
12.5	KZPRERC280820 FORWARD:	02 - PORT SHEPSTONE TO LUSIKISIKI (NEW)		
	QUALITY STREE AT BHUKUZINI P HOSPITAL PROC RETURN: FROM APPROVE	ET, PROCEED TURN RIGHT INTO OSCAR NERO STREET AND ROCEED AND APSS AT NHLEZI, FLAGSTAFF, PLANGWENI, N CEED, TURN LEFT INTO APPROVED TAXI RANK LUSIKISIKI. ED TAXI RANK LUSIKISIKI TURN LEFT INTO R61 NO PICK UP (	TURN LE IKONZO, ON THE E	HT INTO NELSON MANDELA DRIVE, PROCEED TURN LEFT INTO EFT N2, PROCEED ALONG R61 NO PICK UP ON THE ROAD, PASS MAGWAMBU, PHAMATHOU, THANDATHO, SAINT ELIZABETH ROAD, PROCEED ALONG R61 NO PICK UP AT FLAGSTAFF, BIZANA, , TONGASI, SOUTH BROOM TURN RIGHT INTO ALFODAVE TURN
	LEFT INTO R620 N2, PROCEED, T AND TURN LEFT CONDITION: THE	, PASS MARGATE, PASS SHELLY BEACH TURN LEFT INTO R 'URN RIGHT INTO OSCAR NERO STREET TURN LEFT INTO Q 'INTO RYDER STREET INTO APPROVED TAXI RANK PORT SI ERE IS NO PICK UP IN MARGATE ON ROUTE FROM LUSIKISIK	103 IZOT UALITY : HEPSTO	SHA ROAD TURN RIGHT INTO R61 PROCEED AND TURN LEFT INTO STREET, TURN RIGHT INTO NELSON MANDELA DRIVE, PROCEED
12.6	KZPRERC280825 FORWARD:	51 - PORT SHEPSTONE TO BIZANA (NEW)		
	FROM APPROVE QUALITY STREE TURN LEFT INTO	T AND RIGHT INTO NELSON MANDELA DRIVE, PROCEED TU	RN LEFT PASSEN	INTO NELSON MANDELA DRIVE, PROCEED TURN LEFT INTO INTO QUALITY STREET AND RIGHT INTO OSCAR NERO STREET, GERS ON THE ROUTE, PROCEED ALONG R61 PASS SEA VIEW, (IN BIZANA AND OFF-LOAD.
	FROM APPROVE RANK LEFT INTO	ED TAXI RANK BIZANA INTO R61 PROCEED ALONG R61 NO P D N2 PROCEED TURN RIGHT INTO OSCAR NERO STREET AN ELA DRIVE AND TURN LEFT INTO RYDER STREET AND INTO /	D TURN	



e la		transport Department:		GAZETTE
		Transport Province of KwaZulu-Natal		REGION: ALL
1)	Application Nur	nber: APP0151184	2)	Gazette Number: LGKZNG49-2023-MAR
3)		YMON ZAKHELE NXUMALO FAMILY TRUST 11/PMB	4)	Applicant Address: PO BOX 163 NONGOMA 3950
5)	Existing Licenc ID NO. NOT APP	e Holder: NOT APPLICABLE PLICABLE	6)	Existing Licence Holder Address: NOT APPLICABLE
7)	Type of applica	tion: NEW OPERATING LICENCE	8)	Operating Licence Number: LGKZN0801000159
9) 11)	Vehicle Type: B Region: ZULUL		10)	1 X 78 (SEATED) + 0 (STANDING)
12.1	KZNNBCBC6011	NS114781 - VARIOUS BUS ROUTES – FLYMON ZAKHELE		BUST
	FROM: BANGON FORTY) KILOME ZULU) (MAGISTI SUBJECT TO EX PERSONS UNDI OF THE FOLLOV I. A WEDDING II. A FUNERAL III. A RELIGIOUS IV. A SPORTS M	TRES FROM POINTS WITH A RADIUS OF 240 TWO HUN ERIAL DISTRICT OF NONGOMA) (PLICIT CONDITION THAT THE CONVEYANCE OF SUCH	MA) TO POINT DRED AND FO A GROUP OF PARTY FOR	IS WITHIN AREA WITH A RADIUS OF 240 (TWO HUNDRED AND DRTY) KILOMETRES FROM BANGONOMO TO BANGONOMO (KWA- PERSONS MAY ONLY BE UNDERTAKEN THE SAME GROUP OF THE EXCLUSIVE MUTUAL PURPOSE OF ATTENDING ONE OR MORE
	FROM: NONGO! SUBJECT TO EX PERSONS UNDI OF THE FOLLOU I. A WEDDING II. A FUNERAL III. A RELIGIOUS IV. A SPORTS M V. A PICNIC OR	PLICIT CONDITION THAT THE CONVEYANCE OF SUCH	OVINCES OF A GROUP OF PARTY FOR	THE TRANSVAAL AND ORANGE FREE STATE AND RETURN. PERSONS MAY ONLY BE UNDERTAKEN THE SAME GROUP OF THE EXCLUSIVE MUTUAL PURPOSE OF ATTENDING ONE OR MORE
	FROM: MPUNZA EIGHTY) KILOM KILOMETRES FI SUBJECT TO EX PERSONS UNDI OF THE FOLLOV I. A WEDDING II. A FUNERAL	ETRÈS FROM MPUNZANA TO AND RETURN FROM POIN ROM MPUNZANA TO MPUNZANA (KWAZULU), MAGISTEF (PLICIT CONDITION THAT THE CONVEYANCE OF SUCH	A) TO POINTS TS WITHIN A RIAL DISTRIC A GROUP OF	WITHIN AN AREA WITH THE RADIUS OF 48 (FOUR HUNDRED AND N AREA WITH A RADIUS OF 480 (FOUR HUNDRED AND EIGHTY)
	IV. A SPORTS M ROUTE NO. 1	EETING EITHER AS COMPETITORS OR AS SPECTATOR THEIR PERSONAL EFFECTS	S	
		IA (MAGISTERIAL DISTRICT OF NOTSHE) VIA ROYAL ST	ATE HOUSE I	NONGOMA BUS RANK (MAGISTERIAL DISTRICT OF NONGOMA) AND
	FROM ZONYAM CONTINUE LEF BENEDICTINE F	A ALONG ROAD 298 VIA STERLAND (VAN HEERDEN STO Γ ALONG MAIN ROAD 52 VIA ZILVAHOUT STORE, ROYAL	STATE HOU	NGASI STORE TO JUNCTION OF ROAD 298 AND MAIN ROAD 52, SE, BANGAMAYA, QOQODA, MSHANYELO, NHLOPHENKULU, NG MAIN ROAD 52 INTO MAIN STREET (NONGOMA) TO NONGOMA
	FROM ST MARG ROUTE DESCRI	PTION		TO BENEDICTINE HOSPITAL TO NHLOPHENKULU AND RETURN.
	BENEDICTINE H ROUTE NO. 2A	IOSPITAL TO NHLOPHENKULU (JUNCTION MAIN ROADS		1810) ALONG MAIN ROAD 52 VIA NONGOMA BUS RANK, AND RETURN ALONG THE SAME ROUTE
		THEIR PERSONAL EFFECTS IA BUS RANK (NONGOMA) (KWAZULU) VIA WHITE CITY <sup>-</sup> PTION	TO THUSANI	SCHOOL (EMBONJENI) (KWAZULU) AND RETURN.
	THUSANI STOP			AD 234, CONTINUE RIGHT ALONG MAIN ROAD 234 VIA WHITE CITY. NG UNNUMBERED KWA-ZULU ROAD THUSANI SCHOOL
			ia) via pong	OLA SUGAR MILL (MAGISTERIAL DISTRICT OFPIET RETIEF) AND
	FROM BANGON VIA MALOMENI, KWA-ZULU ROA ALONG ROAD D (MAHLANGOSE) R.66 TO THE JU RANK ALONG N THE SAME ROU	OMO ALONG MAIN ROAD 234 TO THE JUNCTION WITH F KWA-MNGAMUDE, OGEDLENI, SIPHETHWINI TO THE JU D ZD. 1815 TO THEJUNCTION WITH AN TNNUMBERED F :523 (ZEEKOOIVLEI) TO THE JUNCTION WITH ROAD 298 I CONTINUE RIGHT ALONG MAIN ROAD 52/3 VIA MAGUD NCTION WITH NATIONAL ROAD N.2 (78/1) CONTINUE LE 2 (78/1) TO THE JUNCTION WITH ROAD 1 867, CONTINUI	JNCTION WIT ROAD (SOVAN 8, CONTINUE DU STOP TO T FT ALONG R	DAD ZD. 1816, CONTINUE RIGHT ALONG KWA-ZULU ROAD ZD.1816 H KWA- ZULU ROAD ZD. 18 1 5 (SOVANE) CONTINUE LEFT ALONG VE), CONTINUE RIGHT ALONG UNNUMBERED ROAD INTO AND LEFT ALONG ROAD 298 TO THE JUNCTION WITH MAIN ROAD 52/3 THE BORDER OF NATAL ARID TRANSVAAL, CONTINUE ALONG ROAD OAD 78/1 TO PONGOLA BUS RANK, RETURN FROM PONGOLA BUS NG ROAD 1867 TO PONGOLA SUGAR MILL AND RETURN ALONG
		ND THEIR PERSONAL EFFECTS: NI, KWA-NJOKO, (NATIVE RESERVE NO. 12-7638) KWA-2	ZULU (MAGIS	TERIAL DISTRICT OF NONGOMA) TO PONGOLA BUS RANK





AS PER SCALE OF CHARGES LAID DOWN IN APPROVED TARRIF BOOK. ROUTE 108/2: NEWCASTLE TO NONGOMA

ROUTE 108/2: NEWCASTLE TO NONGOMA FORWARD: DEPART NEWCASTLE BUS RANK (NEWCASTLE) ALONG CHURCH STREET, TURN LEFT INTO VOORTREKKER STREET, TUM LEFT INTO MURCHISON STREET, U2RN RIGHT INTO HARDWICK STREET, TURN LEFT INTO FARADAY STREET, TURN RIGHT INTO JOOSTE STREET AND PROCEED TO JUNCTION OF ROAD 483, TURN LEFT INTO PROCEED ALONG ROAD 483 VIA NEWCASTLE RAILWAY STATION TO JUNCTION OF UNNUMBERED ROAD TURN INTO AND PROCEED ALONG THIS UNNUMBERED ROAD VIA MADADENI MAGISTRATES COURT ALONG SECTION AND 4 TO ISCOR HOSTELS, PROCEED FURTHER ALONG SECTION 4 AND 5 VIA MADADENI HOSPITAL, PROCEED FURTHER ALONG SECTION 6 VIA MADADENI BREWERY TO JUNCTION OF ROAD 483, NM LET AND PROCEED ALONG ROAD 483 TO JUNCTION OF ROAD 420, TUM LEFT INTO AND PROCEED ALONG ROAD 420 TO JUNCTION OF ROAD 483, NM LET AND PROCEED ALONG ROAD 483 TO JUNCTION OF ROAD 420, TUM LEFT INTO AND PROCEED ALONG ROAD 420 TO JUNCTION OF ROAD 483, NM LET AND PROCEED ALONG ROAD 483 TO JUNCTION OF ROAD 420, TUM LEFT INTO AND PROCEED ALONG ROAD 420 TO JUNCTION OF ROAD 37 (UTRECHT) TO JUNCTION OF VOOR STREET, UTRECHT, TURN LEFT INTO AND PROCEED ALONG VOOR STREET TO THE INTERSECTION OF ROAD 41, TURN RIGHT INTO VAN ROOYEN STREET THEN LEFT INTO HOOG STREET, UTRECHT BUS TERMINUS. THEN FURTHER FROM UTRECHT BUS TERMINUS ALONG HOOG STREET, LEFT INTO VAN ROOYEN STREET, PROCEED ALONG VAN ROOYEN STREET TO JUNCTION OF ROAD 41, TURN LEFT INTO AND PROCEED ALONG ROAD 41 VII SANDSPRUIT, GROOTHOEK, SPARTELSPRUIT TO INTERSECTION OF ROADS 34 AND 54 AT BLOODRIVER (VRYHEID DISTRICT) TURN LEFT INTO AND PROCEED ALONG ROAD 34 WHICH BECOMES CHURCH STREET, VRYHEID. PROCEED ALONG CHURCH STREET TO PRESIDENT STREET, TUM LEFT INTO PRESIDENT STREET, THEN RIGHT INTO UTRECHT STREET, VRYHEID. PROCEED ALONG CHURCH STREET TO PRESIDENT STREET, TUN LEFT INTO PRESIDENT STREET, THEN RIGHT INTO UTRECHT STREET, VRYHEID. PROCEED ALONG CHURCH STREET TO PRESIDENT STREET, TUM LEFT INTO PRESIDENT STREET, THEN RIGHT INTO UTRECHT STREET, VRYHEID. PROCEED ALONG UTRECHT STREET TO MASON STREET BUS RANK, VRYHEID. RETURN:

	Departn Transpo			GAZETTE LGKZNG49-2023-MAR REGION: ALL
1)	Application Number: APP0	151191	2)	Gazette Number: LGKZNG49-2023-MAR
3)	Applicant: DEXELLENT SHID NO. 2014/031272/07 Association: NOT AVAILAB	IUTTLE AND TAXI SERVICE LE	4)	Applicant Address: P O BOX 269 JOZINI 3969
5)	Existing Licence Holder: N ID NO. NOT APPLICABLE	OT APPLICABLE	6)	Existing Licence Holder Address: NOT APPLICABLE
7)	Type of application: NEW C	PERATING LICENCE	8)	Operating Licence Number: NOTAVAILABLE
9)	Vehicle Type: MINIBUS		10)	1 X 15 (SEATED) + 0 (STANDING)
11)	Region: UMKHANYAKUDE			
12.1	KZPRERC2903458 - FROM JC	ZINI TO PRE- ARRANGED PICK UP POI	NTS WITHIN THE	PROVINCE OF KWAZULU-NATAL AND RETURN.

		<b>transport</b> Department: Transport Province of KwaZulu-Natal		GAZETTE LGKZNG49-2023-MAR REGION: ALL
1)	Application Num	<b>ber:</b> APP0151195	2)	Gazette Number: LGKZNG49-2023-MAR
3)	Applicant:  EX ID NO. 2014/031: Association: NC		4)	Applicant Address: P O BOX 269 JOZINI 3969
5)	Existing Licence ID NO. NOT APP	• Holder: NOT APPLICABLE LICABLE	6)	Existing Licence Holder Address: NOT APPLICABLE
7)	Type of applicat	ion: NEW OPERATING LICENCE	8)	Operating Licence Number: NOTAVAILABLE
9)	Vehicle Type: M	INIBUS	10)	1 X 13 (SEATED) + 0 (STANDING)
11)	Region: UMKHA	NYAKUDE		
12.1	KZPRERC290345	8 - FROM JOZINI TO PRE- ARRANGED PICK UP POI	NTS WITHIN THE	PROVINCE OF KWAZULU-NATAL AND RETURN.

	<b>transport</b> Department: Transport Province of KwaZulu-Natal		GAZETTE LGKZNG49-2023-MAR REGION: ALL
1)	Application Number: APP0151198	2)	Gazette Number: LGKZNG49-2023-MAR
3)	Applicant:   EXELLENT SHUTTLE AND TAXI SERVI ID NO. 2014/031272/07 Association: NOT AVAILABLE	CE 4)	Applicant Address: P O BOX 269 JOZINI 3969
5)	Existing Licence Holder: NOT APPLICABLE ID NO. NOT APPLICABLE	6)	Existing Licence Holder Address: NOT APPLICABLE
7)	Type of application: NEW OPERATING LICENCE	8)	Operating Licence Number: NOTAVAILABLE
9)	Vehicle Type: MINIBUS	10)	1 X 9 (SEATED) + 0 (STANDING)
11)	Region: UMKHANYAKUDE		
12.1	KZPRERC2903458 - FROM JOZINI TO PRE- ARRANGED F	PICK UP POINTS WITHIN THE	PROVINCE OF KWAZULU-NATAL AND RETURN.

		transport		GAZETTE
2		Department:		LGKZNG49-2023-MAR
		Transport		REGION: ALL
	SAME	Province of KwaZulu-Natal		
1)		nber: APP0151303	2)	Gazette Number: LGKZNG49-2023-MAR
3)	Applicant: S MC ID NO. 90032005	551088	4)	Applicant Address: M196 BHUNGEZI ROAD
	Association: IN/	ANDA TAXI OWNERS ASSOCIATION		KWAMASHU 4359
5)	Existing Licence ID NO. NOT APP	e Holder: NOT APPLICABLE PLICABLE	6)	Existing Licence Holder Address: NOT APPLICABLE
7)	Type of applicat	ion: NEW OPERATING LICENCE	8)	Operating Licence Number: LGKZN1403001321
9)	Vehicle Type: M	INIBUS TAXI	10)	1 X 9-16 (SEATED) + 0 (STANDING)
11)	Region: GREAT			
12.1	12.1 22060A2206LS00049212 - 1.5 EMTSHEBHENI TO DURBAN VIA CONGO INANDA: CONGO TO DURBAN FROM THE STARTING POINT AT EMSTHEBHENI TAXI RANK ON M25/MR93, ALONG MR93 AROUND THE CIRCLE, TURNING RIGHT INTO M27, TURNING RIGHT INTO UN-NAMED ROAD AND PROCEED TO CONGO AND RETURN ALONG THE SAME ROUTE TURNING LEFT INTO M27, ALC TURN LEFT INTO MR93, ALONG MR93, INTO KWAMASHU HIGHWAY (M25), INTO NORTH COAST ROAD (R12), INTO UMGENI ROAD, (INTO SOI AND PROCEED TO SOLDIER'S WAY TAXI RANK), OR (RIGHT INTO LEOPOLD STREET, RIGHT INTO WARWICK AVENUE, INTO CENTENARY RO PROCEED TO CENTENARY ROAD TAXI RANK), OR (RIGHT INTO BRICKHILL ROAD, INTO POINT ROAD, RIGHT INTO BAY TERRACE, RIGHT INTO STA STREET, LEFT INTO ARGYLE ROAD, RIGHT INTO BRICKHILL ROAD, INTO POINT ROAD, RIGHT INTO BAY TERRACE, RIGHT INTO STA STREET, LEFT INTO ORDNANCE ROAD, LEFT INTO SOLDIER'S WAY, RIGHT INTO QUEEN STREET, RIGHT INTO FIELD STREET AND PROCEED SOLDIER'S WAY TAXI RANK).SOLDIER'S WAY, RIGHT INTO STREET, INTO RUSSEL STREET, LEFT INTO LEOPOLD STREET, RIGHT INTO FIRE SWAY, RIGHT INTO CENTENARY ROAD AND PROCEED TO CENTENARY AND PRO SOLDIER'S WAY TAXI RANK.			
12.2	NAMIBIA TO DUI FROM THE STAP POLICE STATIO ROAD TO NAMIE NEWLANDS EXF M21 OFF-RAMP, ALONG UMGENI	RTING POINT AT EMTSHEBHENI TAXI RANK ON M25/M N, ALONG NEWLANDS EXPRESS WAY, TURNING INTO BIA, CONTINUE ALONG AN UN-NAMED ROAD, TURN RI RESS WAY, INTO MR93, ALONG MR93, INTO KWAMAS CONTINUE ALONG THE OFF-RAMP TO THE INTERSE ROAD AND CONTINUE AS PER (1.4) OR (1.5) ABOVE.	IR93, ALONG MI ) F16 TREE ROA IGHT INTO F16 SHU HIGHWAY (	R93 AROUND THE CIRCLE, PROCEED STRAIGHT PASSING INANDA D, ALONG F16 TREE ROAD, TURNING LEFT INTO AN UN-NAMED TREE ROAD, RIGHT INTO NEWLANDS EXPRESS WAY, ALONG M25), ALONG M25, TURN RIGHT INTO N2, ALONG N2, LEFT INTO 9 (UMGENI ROAD), LEFT INTO M19, INTO UMGENI ROAD (R102),
12.3	INANDA GLEBE/ TRAFFIC CIRCLI DRIVE, ALONG INTO ITHENDE D	E, INTO NEWLANDS EXPRESS WAY (P138), PASSING I BHEKUZULU DRIVE, TURN LEFT INTO A ROAD LEADIN DRIVE PASSING THE FIRST LEFT, TURNING LEFT JUS`	NANDA POLICE NG TO NAMIBIA T BEFORE ETHE	II TAXI RANK ON M25/MR93, ALONG THE M25, PASSING THE STATION-(INTO EMASTEBHISINI OR TURN LEFT INTO BHEKUZULU AND RETURN TURNING TO BHEKUZULU DRIVE OR TURNING LEFT EMBENI BUTCHERY, ALONG THIS ROAD UNTIL THE T-JUNCTION UD PROCEED TO TAXI RANK IN EMTSHEBHENI ON M25/MR93.
12.4	FROM EMTSHEE	0049217 - EMTSHEBHENI TO UMHLANGA ROCKS : SHENI TAXI RANK ON M25/MR93, ALONG MR93, INTO H IFF-RAMP TO THE M41, RIGHT INTO THE M41, ALONG CKS DRIVE, INTO LIGHTHOUSE ROAD, LEFT INTO TAN	THE M41, LEFT	SHWAY (M25), ALONG THE M25, LEFT INTO THE N2, ALONG THE N2, INTO AN OFF-RAMP TO UMHLANGA ROCKS DRIVE, LEFT INTO AN APPROVED TAXI RANK ON TANAGER WAY.
12.5	FROM ANY OF T INTO MR93, ALC ALONG THE N3, RIGHT INTO SOI RETURN ROUTE 4.1. FROM CENT REVERSE. 4.2. FROM SOLD IN 4.1 5. FROM ANY OF	INTO OLD DUTCH ROAD ? (LEFT INTO CENTÉNARY R LDIERS WAY AND PROCEED TO SOLDIERS WAY TAXI IS: ENARY ROAD TAXI RANK RETURN TO WESTERN FRE DIERS WAY TAXI RANK INTO PINE STREET AND PROC THE ABOVE STARTING POINTS TO DURBAN : VIA NO NG THE MR93, INTO KWAMASHU HIGHWAY (M25), AL	M25 TURN RIG IOAD AND PROC RANK AND RET EEWAY, M3 AND EED TO THE WI ORTH COAST RO	RETURN TO STARTING POINT ALONG THE SAME ROUTE IN ESTERN FREEWAY (N3) AND RETURN TO THE STARTING POINT AS
12.6	FROM EMTSHEE LEFT INTO AN C UMHLANGA ROUTE UMHLANGA ROUTE UMHLANGA ROU FROM AN APPR UMHLANGA ROU ALTERNATE 1 RIGHT INTO THE (M25), RIGHT IN ALTERNATE 2 UMHLANGA ROU INTO MR93 AND RESTRICTION	IFF-RAMP TO THE M41, RIGHT INTO THE M41, ALONG CKS DRIVE, INTO LIGHTHOUSE ROAD, LEFT INTO TAN E CKS TO EMTSHEBHENI OVED TAXII RANK IN TANAGER WAY, ALONG TANAGE CKS DRIVE, E ON-RAMP TO THE M41, ALONG THE M41, LEFT INTO TO KWAMASHU HIGHWAY, ALONG M25, INTO MR93, A CKS DRIVE, RIGHT INTO BLACKBURN ROAD, RIGHT IN PROCEED TO EMTSHEBHENI TAXI RANK ON M25/MR WWN OF PASSENGERS ON UMHLANGA ROCKS DRIVE	THE M41, LEFT JAGER WAY TO R WAY, RIGHT I THE N2, ALONG ND PROCEED 1 ITO NORTH CO, 193.	NTO LAGOON DRIVE, RIGHT INTO LIGHTHOUSE ROAD, INTO G THE N2, LEFT INTO THE OFF-RAMP TO KWAMASHU HIGHWAY
12.7	2206OA21004R0	0049220 - PUTCO DEPORT TO DURBAN VIA MSHAYAZ	AFE.	
		RIGHT BEFORE DEPART, PROCEED ALONG THE NAM		AMSHAYAZAFE (OLD CASSIM STORE), PROCEED ALONG THAT ND RETURN TURNING RIGHT INTO M25 AND PROCEED AS IN (1.4)

	transport	GAZETTE
	Department:	LGKZNG49-2023-MAR
	Transport Province of KwaZulu-Natal	REGION: ALL
12.8	22060A21004R00049221 - PUTCO DEPOT TO DURBAN PUTCO DEPORT/SPORTS GROUND/SAWOTIFROM: EMTSHEBHENI TAXI RANK ON MEMEORIAL/KWAMAWULA, TURN LEFT INTO A ROAD OPPOSITE THE ROAD LEAE JUST AFTER THE SPORTS GROUND, CONTINEU PASSING KWASAWOTI, AT THE T WHICH BECOMES WESTHAM DRIVE, TURN RIGHT PASSING THE SPORTS GROUN	ING TO THE OLD PUTCO DEPORT, ALONG THIS ROAD TURNING LEFT -JUNCTION TURN RIGHT PROCEEDING UNTIL THE T-JUNCTION
12.9	2206RP21004R00049209 - AMATIKWE TO DURBAN FROM EMTSHEBHENI TAXI RANK ON MR25/MR93, ALONG MR93, AROUND THE CII AMATIKWE(SS), AND RETURN ALONG M27, TURN LEFT INTO MR93, ALONG MR93, ALONG N2, LEFT INTO INANDA ROAD (M21) OFF-RAMP, LEFT INT INTO INANDA RO NORTH COAST ROAD, INTO UMGENI ROAD.	INTO KWAMASHU HIGHWAY(M25), ALONG M25, RIGHT INTO N2,
12.10	2206OA21004R00049210 - NYONI THWELENYE TO DURBAN	
	FROM EMTSHEBHENI TAXI RANK ON MR25/MR93, AROUND THE CIRCLE, TURNIN PROCEED ALONG ALONG ROAD TO NYONI THWELENYE, AND RETURN TO M27, A KWAMASHU HIGHWAY(M25), ALONG M25, RIGHT INTO THE N2, LEFT INTO INAND/ ROAD, INTO SEA COW LAKE ROAD, RIGHT INTO NORTH COAST ROAD, INTO UMG	LONG M27, LEFT INTO MR93, ALONG MR93, INTO MR936, INTO NROAD(M21) OFF-RAMP, LEFT INTO INANDA ROAD, ALONG INANDA
12.11	2206OA21004R00049213 - EMSTHEBHENI TO DURBAN VIA EMACHOBENI (INANDA	/ GWALA'S HOUSE
	FROM THE STARTING POINT AT EMSTHABHENI TAXI RANK ON M25/MR93, ALONG POLICE STATION, ALONG NEWLANDS EXPRESS WAY(D138), ALONG NEWLANDS PASSING (ETHEMBENI) STORE TO EMEPHENI.	
	RETURN.	
	ALONG DALMENNY ROAD, TURNING LEFT INTO NEWLANDS EXPRESS WAY, PRO RETURN ALONG NEWLANDS EXPRESS WAY, INTO MR93, ALONG MR93, INTO KW, N2,LEFT INTO M25 OFF-RAMP, (LEFT INTO M21 (INANDA ROAD), ALONG M21, INTO INTO NORTH COAST ROAD OR PROCEED ALONG THE OFF-RAMP, TURN LEFT INT ROAD, AND CONTINUE AS PER (1.4) OR (1.5).	AMASHU HIGHWAY (M25), ALONG M25, RIGHT INTO N2, ALONG D SEA COW LAKE ROAD, RIGHT INTO NORTH COAST ROAD, RIGHT
12.12	2206OA21004R00049214 - NGONGWENI TO DURBAN	
	FROM THE TAXI RANK AT EMSTHEBHENI ON M25/MR93, ALONG MR93 PASSING T P138, TURING RIGHT AFTER PASSING EMASTEBHENI, CONTINUE ALONG THE RC CONTINUE ALONG THE ROAD TURNING RIGHT INTO OLD MACHOBENI ROAD, ALL OFFICE BUILDING AND CONTINUE PASSING ZIMELENI STORE CONTINUE PASSIN AND PROCEED UNTIL THE T-JUNCTION WITH M27 AND PROCEED TO EMTSHEBH	ADP138, TURNING RIGHT AFTER PASSING EMASTEBHISINI, NG OLD MACHOBENI ROAD, TURN LEFT NEAR THE OLD POST G VUSUKUKHANYA PRIMARY SCHOOL. AT THE T-JUNCTION WITH M27
12.13	2206LS2206OA00049231 - RETURN ROUTES: DURBAN TO INANDA (EMTSHEBHEN	TAXI RANK)
	3.1. FROM SOLDIERS WAY TAXI RANK, RIGHT INTO FIELD STREET, INTO ALBERT INTO KWAMASHU HIGHWAY (M25), INTO MR93 AND PROCEED TO EMTSHEBHENI THE FORWARD JOURNEY.	
	OR	
	3.2. RIGHT INTO FIELD STREET, LEFT INTO LEOPOLD STREET, INTO CANNONGAT ALONG THE N2, LEFT INTO KWAMASHU HIGHWAY (M25), ALONG THE M25AND PF	
12.14	2206LS2206OA00049232 - FROM CENTENARY ROAD TAXI RANK.	
	RIGHT INTO MARKET ROAD, LEFT INTO ALICE STREET, LEFT INTO ALBERT STRE HIGHWAY (M25) INTO M93, PROCEED TO EMTSHEBHENI TAXI RANK AND TO ANY IN REVERSE.	
	OR	
	RIGHT INTO MARKET ROAD, ALONG MARKET ROAD, RIGHT INTO LEOPOLD STRE BOUND), INTO THE N2 ALONG THE N2, LEFT INTO KWAMASHU HIGHWAY (M25), A STARTING.	
12.15	2206052206LS00049239 - CENTENARY TO SOLDIERS WAY FROM ANY OF THE ABOVE STARTING POINTS TO DURBAN:VIA NORTH COAST RO ALONG M25,INTO NORTH COAST ROAD, INTO UMGENI ROAD AND CONTINUE AS	
12.16	2206OA21004R00049208 - 1. MTSEBHENI TO DURBAN VIA EKUKHANYENI.	
	1.1 EKUKHANYENI TO DURBAN FROM EMTSHEBHENI TAXI RANK(DESPATCHING POINT)ONM25/MR93, ALONG MF ALONG M27 AND PROCEED INTO EKUKHANYENI, RETURN ALONG M27, TURNING ALONG M25, RIGHT INTO N2, ALONG THE N2, TURNING LEFT AT THE OFF-RAMP T LAKE ROAD, RIGHT INTO NORTH COAST ROAD, INTO UMGENI ROAD AND CONTIN ROUTE.	LEFT INTO MR93, ALONG MR93, INTO KWAMASHU HIGHWAY(M25), O M21(INANDA ROAD), LEFT INTO INANDA ROAD, INTO SEA COW
12.17	2206OA2206LS00049211 - 1.4 MTSHEBHENI TO DURBAN VIA NGOQOKAZI.	
	NGOQOKAZI TO DURBAN. FROM THE STARTING POINT AT EMTSHEBHENI TAXI RANK ON MR25/MR93,ALON M27, LEFT INTO MR93/M25, ALONG M25, INTO KWA-MASHU HIGHWAY(M25), TURN ROAD)OFF-RAMP, LEFT INTO M21, INTO SEA COW LAKE ROAD, RIGHT INTO NOR WAY TAXI RANK, OR RIGHT INTO LEOPOLD STREET, RIGHT INTO WARWICK AVEN TAXI RANK.	RIGHT INTO N2, ALONG THE N2, TURN LEFT INTO THE M21 (INANDA TH COAST ROAD, INTO SOLDIER'S WAY AND PROCEED TO SOLDIER'S

	<b>transport</b> Department:         Transport         Province of KwaZulu-Natal		GAZETTE LGKZNG49-2023-MAR REGION: ALL		
1)	Application Number: APP0151326	2)	Gazette Number: LGKZNG49-2023-MAR		
3)	Applicant: LN MBAMBO ID NO. 8701155465086 Association: QOLOQOLO TAXI ASSOCIATION	4)	Applicant Address: P.O BOX 533 UMZINTO 4200		
5)	Existing Licence Holder: NOT APPLICABLE ID NO. NOT APPLICABLE	6)	Existing Licence Holder Address: NOT APPLICABLE		
7)	Type of application: NEW OPERATING LICENCE	8)	Operating Licence Number: NOTAVAILABLE		
9)	Vehicle Type: MINIBUS	10)	1 X 15 (SEATED) + 0 (STANDING)		
11)	Region: UGU-OGWINI				
12.1	22066V2206LS10056319 - UMZINTO TO QOLOQOLO				
	FROM APPROVED TAXI RANK LOAD AND PROCEED WITH P197 A	ND PROCEED WITH	P75 TO QOLOQOLO LOCATION.		
12.2	22067A2206LS10056323 - PORT SHEPSTONE TO QOLOQOLO				
	FROM APPROVED TAXI RANK LOAD AND PROCEED WITH R102 P	ROCEED SPOFU R	DAD TO LELLAS DRIFT 5 TO QOLOQOLO LOCATION.		
12.3	2206LS22066V10056333 - NOMOYI TO UMZINTO FROM APPROVED TAXI RANK LOAD AND PROCEED WITH D955 T	O LELLOS DRIFT 5	PROCEED WITH D955 TO HELLOS TO UMZINTO TAXI RANK.		
12.4	2206LS2206LS00056318 - EMADUNGENI TO DURBAN.				
	FROM EMADUNGENI PICK UP PROCEED WITHI UMGAI ROAD PIC TAXI RANK DROP OFF ONLY PROCEED WITH P22 PROCEED WITH ISIPINGO THROUGH JOYNER ROAD PROCEED WITH M35 DROP C BACK TO N2 FREEWAY PROCEED WITH M4 FREEWAY TO WARW	H P23 ROAD VIA SC OFF ONLY PROCEE	OTBURGH DROP OFF ONLY PROCEED WITH N2 FREEWAY VIA D WITH M35 DROP OFF ONLY PROCEED WITH PROSPECTON ROAD		
12.5	2206LS2206LS00056320 - DURBAN TO QOLOQOLO.				
	FROM APPROVE TAXI RANK LOAD AND PROCEED WITH M4 PROCEED WITH N2 SOUTH AND PROCEED WITH P197 TO P75 AND QOLOQOLO GET TO LOCATION.				
12.6	2206LS2206LS00056322 - TURTON TO QOLOQOLO.				
	FROM APPROVED TAXI RANK LOAD AND PROCEED TO SPOFU R	OAD PROCEED WIT	H LELLOS DRIFT 5 TO QOLOQOLO LOCATION.		
12.7	2206LS2206LS00056324 - DURBAN TO NOMOYI FROM APPROVED TAXI RANK LOAD AN PROCEED N2 SOUTH AN		//4 PROCEED N2 SOUTH AND PROCEED WITH P197 TO P75 AND		
12.8	PROCEED WITH LELLOS DRIFT 5 TO D955 TO NOMOYI LOCATION 2206LS2206LS00056325 - DURBAN TO EMADUNGENI				
	FROM APPROVED TAXI RANK LOAD AND PROCEED WITH M4 PRO TO MADUNGENI ROAD TO MADUNGENI AREA.	OCEED WITH N2 SC	PUTH PROCEED WITH P197 TO P75 PROCEED WITH UMGAI ROAD		
12.9	2206LS2206LS00056328 - DADENI TO DURBAN				
	FROM APPROVED TAXI RANK LOAD AND PROCEED WITH D955 P DURBAN TO WARWICK AVENUE.	ROCEED LELLOS D	RIFT TO P75 PROCEED WITH N2 NORTH PROCEED WITH M4		
12.10	2206LS2206LS00056329 - HYMAN TO TURTON				
<u> </u>	FROM APPROVED TAXI LOAD PROCEED WITH LELLOS DRIFT 5 P	ROCEEWD WITH SI	POFU ROAD TO TURTON LOCATION.		
12.11	2206LS2206LS00056330 - LELLOS DRIFT TO TURTON				
10.10	FROM APPROVED TAXI RANK LOAD PROCEED WITH LELLOS DRI	IFT 5 TO SPOFU RC	AD PROCEED TO TURTON LOCATION.		
12.12	2206LS2206LS00056331 - LELLOS DRIFT TO DURBAN FROM APPROVED TAXI RANK AND PROCEED EITH LELLOS DRIF N2 FREEWAY PROCEED WITH M4 TO WARWICK TAXI RANK.	T 5 PROCEED WITH	D955 BHOBHWENI LOATION PROCEED TO R102 PROCEED WITH		
12.13	2206LS2206LS00056332 - EMADUNGENI TO UMGOHA				
10.14	FROM APPROVED TAXI RANK LOAD AND PROCEED WITH MADUN	NGENI ROAD PROC	EED WITH P75 TO P197 PROCEED TO UMHOHA TAXI RANK.		
12.14	2206LS2206SH10056326 - QOLOQOLO TO SCOTTBURGH				
12.15	FROM APPROVED TAXI RANK LOAD PROCEED WITH P75 PICK UP TAXI RANK. 2206SH2206LS10056327 - SCOTTBURGH TO QOLOQOLO	P PROCEED WITH F	197VIA UMZINTO PROCEED WITH P22 TO P23 TO SCOTTBURGH		
12.13					
12.16	FROM APPROVED TAXI TRANK LOAD PROCEED WITH P23 TO P2: 2209WC22066V10055990 - QOLOQOLO TO UMZINTO.	2 PROCEED WITH F	197 TO P75 TO QUEUQUEU LUACTION.		
12.17	FROM QOLOQOLO TAXI RANK PICK UP AND PROCEED WITH RO/ 2209WC22067A10055993 - QOLOQOLO TO PORT SHEPSTONE	AD P75 JUINING UM	ZINTO TAALKANK DIKECT AND KETUKN.		
	FROM QOLOQOLO PROCEED WITH P75 PICK AND PROCEED WIT PROCEED WITH R102 DIRECT TO PORT SHEPSTONE RANK AND				



### transport

Department: Transport **Province of KwaZulu-Natal** 

# GAZETTE

LGKZNG49-2023-MAR REGION: ALL

12.18 2209WC2206LS00055991 - QOLOQOLO TO DURBAN.

	FROM QOLOQOLO TAXI RANK PICK UP AND PROCEED WITH P197 ROAD, FROM P19 TO N2 FREEWAY PROCEEDING TO DURBAN JOYNER ROAD DROP OFF ONLY PROCEED TO M35 ROAD DROP OFF ONLY PROCEED WITH PROSPECTON ROAD JOINING OLD MAIN ROAD ISIPINGO JOINING M35 DROP OFF ONLY PROCEED TO R102 DROP OFF ONLY PROCEED WITH HIMALAYA ROAD DROP OFF ONLY PROCEED TO M4 FREEWAY TO DURBAN RANK IN WARWICK AVENUE AND RETURN USING M4 FREEWAY BACK TO N2 DIRECT AND RETURN TO KWA QOLOQOLO.
12.19	2209WC2206LS00055995 - NOMOYI TO DURBAN
	FROM NOMOYI /SNAGQU PICK UP AND PROCEED WITH D955 ROAD PICK UP PROCEED WITH LELLOS DRIFT 5 PICK UP A PROCEED WITH ROAD P75 PICK UP AND PROCEED WITH ROAD P197 INTO UMZINTO TAXI RANK, DROP OFF ONLY WITH ROAD P22 JOIN P23 ROAD INTO SCOTTBURGH TAXI RANK DROP OFF ONLY PROCEED WITH N2 FREEWAY INTO ISIPINGO DROP OFF ONLY, PROCEED WITH JOYNER ROADE DROP OFF ONLY PROCEED WITH M35 DROP OFF ONLY, CROSS PROSPECTON ROAD WITH RANA ROAD DROP OFF ONLY PROCEED WITH M35 DROP OFF ONLY CROSS PROSPECTON ROAD WITH RANA ROAD DROP OFF ONLY PROCEED.
12.20	2209WC2209WC00055992 - QOLOQOLO TO TURTON
	FROM QOLOQOLO PROCEED WITH P75 PICK UP AND PROCEED WITH LELLOS DRIFT 5 PICK UP PROCEED WITH SPOFU ROAD PICK UP AND PROCEED TO TURTON RANK AND LOAD BACK TO QOLOQOLO.

		<b>transport</b> Department: Transport Province of KwaZulu-Natal		<b>GAZETTE</b> LGKZNG49-2023-MAR REGION: ALL
1)	Application Nun	nber: APP0151345	2)	Gazette Number: LGKZNG49-2023-MAR
3)	Applicant: JS M ID NO. 84092054 Association: MN		4)	Applicant Address: B 1122 FOLWENI UMBUMBULU DURBAN
5)	Existing Licence ID NO. NOT APF	e Holder: NOT APPLICABLE PLICABLE	6)	4105 Existing Licence Holder Address: NOT APPLICABLE
7)	Type of applicat	ion: NEW OPERATING LICENCE	8)	Operating Licence Number: NOTAVAILABLE
9)	Vehicle Type: M	INIBUS	10)	1 X 15 (SEATED) + 0 (STANDING)
11)	Region: NINGIZ	MU 2		
12.1	<ul> <li>2209WC2209WC00052219 - KWA MNYANDU TO ISIPINGO</li> <li>FROM KWA MNYANDU STATION PROCEED ALONG UNNAMED ROAD PROCEED ALONG, LEFT INTO ROAD TOWARDS Q SECTION PASS 1722 ON THE LEFT. TURN LEFT TO MANGO CLOSE. PASS SOLO WEST TO THE RIGHT. PASS FERN CRESCENT ON THE LEFT, PASS BANANA ROAD ON THE RIGHT, PASS MASITHOLE CLOSE ON THE RIGHT, PASS 2ND BANANA ROAD ON THE RIGHT WHERE IT JOINS WIDLEBE ROAD AGAIN, TURN RIGHT WHERE UMDLEBE JOINS WITH BANANA ROAD, DRIVE BACK ON UMDLEBE ROAD TO THE STATION (KWA MNYANDU), TURN RIGHT TO MANGO CLOSE, TURN, RIGHT INTO ROAD 1703, PASS THE STATION LOADING ALL STOPS, PASS ROAD 1720 ON THE LEFT. PASS ROAD 1729 ON THE RIGHT. PASS ROAD 1730, ON THE RIGHT PASS ROAD 1717 ON THE LEFT, PASS ROAD 1741 ON THE RIGHT (GFRICE STOP) PASS ROAD 1745 ON THE RIGHT, PASS ROAD 1701 ON THE RIGHT PASS ROAD 1715 ON THE LEFT. PASS ROAD 1743 ON THE RIGHT (GASA STOP) LOADING, PASS ROAD 1706 ON THE RIGHT, VURN LEFT INTO ROAD 1720, PASS ROAD 1702, PASS ROAD 1708 ON THE LEFT, PASS ROAD 1704 ON THE LEFT. RIGHT INTO MANGOSUTHU HIGHWAY TOWARD DURBAN. PASS MANGOSUTHU TECHNIKON ON THE RIGHT, PASS 15T AND 2ND ROBOTS AND LOADING ZONE AT LEFT, AFTER THIRD ROBOTS AT KWA MDLADLA TURN RIGHT INTO PRINCE MCWAYIZENI DRIVE TO ISIPINGO NEXT TO UMLAZI COURT, PASS SAPS ON THE LEFT, PASS BOREN GARAGE ON THE LEFT. TAKE LAST LOADING POINT AT MALANDENI TURN 20FF AFTER PASING JEENA SHOPPING CENTRE ON THE RIGHT, TURN RIGHT TO OLD MAIN ROAD, PASS PILGRIM RAILWAY STATION (MAY OFFLOAD), PASS ROBOTS ACROSS PROSPECTON ROAD, PASS METRO POLICE ON THE RIGH, TURN RIGHT INTO ALEXANDER AVENUE NEXT TO PICK N WIN AND OFFLOAD, PLOAD SAR POSPECTON ROAD, PASS METRO POLICE ON THE RIGH, TURN RIGHT INTO ALEXANDER AVENUE NEXT TO PICK N WIN AND OFFLOAD, TURN RIGHT TO THOMAS AVENUE BEFORE REDBRO CENTRE, TURN RIGHT INTO ALEXANDER AVENUE NEXT TO PICK TO WIN AND OFFLOAD, TURN RIGHT TO THOMAS AVENUE BEFORE REDBRO CENTRE, TURN RIGHT INTO ALEXANDER THE RANK NEXT TO ELECTRICTY POLE GPK CO4.</li> </ul>			
12.2	2209WC2209WC	00052220 - ISIPINGO TO KWA MNYANDU		
	THE LEFT. CROS OF OLD MAIN RO MALANDENI TUR RIGHT OFFLOAD TECHNIKON ON ROAD 1703, PAS	WAS AVENUE TOWARDS INWADI ROAD. TURN RIGHT ON IN SS THE ROBOTS STRAIGHT LEAVING PROSPECTON ROAD DAD OPPOSITE GLEBE STADIUM. PASS JEENA SHOPPING C RN OFF PASS ENGEN GARAGE PROCEDING TOWARDS SAF DING AT ALL THESE POINTS. LEFT TO. MANGOSUTHU HIGH THE LEFT AND TURN LEFT INTO ROAD 1702, PASS TOW LE SS GASA RANK OFFICE AND LONDOLO. STOPS, OFFLOADIN O CLOSE. TURN LEFT TO UMDLEBE (OFFLOADING) TILL IT J	on the center ps pass way, tu ft gate g. offl	DAD. TURN LEFT INTO OLD MAIN ROAD. PASS METRO POLICE ON RIGHT. TURN LEFT INTO PRINCE MCWAYIZENI DRIVE AT THE END ON THE LEFT ACROSS ROBOTS. START OFFLOADING AT UMLAZI TECHNICAL ON THE LEFT. PASS UMLAZI COURT ON THE IRN LEFT TO COM. TECH ON THE LEFT, PASS MANGOSUTHU ES ON THE MANGOSUTHU TECHNIKON AND TURN RIGHT TO THE OAD AT KWA MNYANDU STATION. PROCEED ON ROAD AND TURN NANA ROAD AFTER OFFLOADING COME BACK TO RANK AT KWA

		<b>transport</b> Department: Transport		GAZETTE LGKZNG49-2023-MAR BEGION: ALL	
	AND	Province of KwaZulu-Natal		REGION: ALL	
1)	Application Nun	nber: APP0151348	2)	Gazette Number: LGKZNG49-2023-MAR	
3)	Applicant: LN D ID NO. 72011555 Association: QC		4)	Applicant Address: P.O BOX 35992 UMZINTO 4200	
5)	Existing Licence ID NO. NOT APP	e Holder: NOT APPLICABLE PLICABLE	6)	Existing Licence Holder Address: NOT APPLICABLE	
7)	Type of applicat	tion: NEW OPERATING LICENCE	8)	Operating Licence Number: NOTAVAILABLE	
9)	Vehicle Type: M	IINIBUS	10)	1 X 15 (SEATED) + 0 (STANDING)	
11)	Region: UGU-O	GWINI			
12.1	22066V2206LS10	0056319 - UMZINTO TO QOLOQOLO			
	FROM APPROVE	ED TAXI RANK LOAD AND PROCEED WITH P197	7 AND PROCEED WITH	H P75 TO QOLOQOLO LOCATION.	
12.2	22067A2206LS10	0056323 - PORT SHEPSTONE TO QOLOQOLO			
12.3		ED TAXI RANK LOAD AND PROCEED WITH R102 0056333 - NOMOYI TO UMZINTO	2 PROCEED SPOFU R	OAD TO LELLAS DRIFT 5 TO QOLOQOLO LOCATION.	
			5 TO LELLOS DRIFT 5	PROCEED WITH D955 TO HELLOS TO UMZINTO TAXI RANK.	
12.4	FROM EMADUN TAXI RANK DRO ISIPINGO THRO	IP OFF ONLY PROCEED WITH P22 PROCEED W UGH JOYNER ROAD PROCEED WITH M35 DRO	/ITH P23 ROAD VIA SC P OFF ONLY PROCEE	TH ROAD P75 PICK UP PROCEED WITH ROAD P197 VIA UMZINTO COTBURGH DROP OFF ONLY PROCEED WITH N2 FREEWAY VIA D WITH M35 DROP OFF ONLY PROCEED WITH PROSPECTON ROAD	
12.5		20056320 - DURBAN TO QOLOQOLO.	RWICK AVENUE IN DU	RBAN RANK DROP OFF AND LOAD BACK TO EMADUNGENI.	
12.0	2206LS2206LS00056320 - DURBAN TO QOLOQOLO. FROM APPROVE TAXI RANK LOAD AND PROCEED WITH M4 PROCEED WITH N2 SOUTH AND PROCEED WITH P197 TO P75 AND QOLOQOLO GET TO LOCATION.				
12.6	2206LS2206LS00	0056322 - TURTON TO QOLOQOLO.			
	FROM APPROVE	ED TAXI RANK LOAD AND PROCEED TO SPOFU	J ROAD PROCEED WI	TH LELLOS DRIFT 5 TO QOLOQOLO LOCATION.	
12.7	2206LS2206LS00	0056324 - DURBAN TO NOMOYI			
12.8	PROCEED WITH	ED TAXI RANK LOAD AN PROCEED N2 SOUTH A I LELLOS DRIFT 5 TO D955 TO NOMOYI LOCATI 2056325 - DURBAN TO EMADUNGENI		M4 PROCEED N2 SOUTH AND PROCEED WITH P197 TO P75 AND	
	FROM APPROVE		PROCEED WITH N2 SC	DUTH PROCEED WITH P197 TO P75 PROCEED WITH UMGAI ROAD	
12.9	2206LS2206LS00	0056328 - DADENI TO DURBAN			
		ED TAXI RANK LOAD AND PROCEED WITH D955 RWICK AVENUE.	5 PROCEED LELLOS E	DRIFT TO P75 PROCEED WITH N2 NORTH PROCEED WITH M4	
12.10	2206LS2206LS00	0056329 - HYMAN TO TURTON			
	FROM APPROVE	ED TAXI LOAD PROCEED WITH LELLOS DRIFT 5	5 PROCEEWD WITH S	POFU ROAD TO TURTON LOCATION.	
12.11	2206LS2206LS00	0056330 - LELLOS DRIFT TO TURTON			
		ED TAXI RANK LOAD PROCEED WITH LELLOS D	DRIFT 5 TO SPOFU RC	DAD PROCEED TO TURTON LOCATION.	
12.12	FROM APPROVE		RIFT 5 PROCEED WITH	1 D955 BHOBHWENI LOATION PROCEED TO R102 PROCEED WITH	
12.13		ROCEED WITH M4 TO WARWICK TAXI RANK. 0056332 - EMADUNGENI TO UMGOHA			
			UNGENI ROAD PROC	EED WITH P75 TO P197 PROCEED TO UMHOHA TAXI RANK.	
12.14	2206LS2206SH1	0056326 - QOLOQOLO TO SCOTTBURGH			
	TAXI RANK.		UP PROCEED WITH F	P197VIA UMZINTO PROCEED WITH P22 TO P23 TO SCOTTBURGH	
12.15		0056327 - SCOTTBURGH TO QOLOQOLO			
10.40		ED TAXI TRANK LOAD PROCEED WITH P23 TO I	P22 PROCEED WITH F	P197 TO P75 TO QOLOQOLO LOACTION.	
12.16	12.16 2209WC22066V10055990 - QOLOQOLO TO UMZINTO.				
12.17		LO TAXI RANK PICK UP AND PROCEED WITH R 0055993 - QOLOQOLO TO PORT SHEPSTONE	IUAD P75 JOINING UN	IZINTO TAXI KANK DIRECT AND RETURN.	
12.17					
	FROM QOLOQOLO PROCEED WITH P75 PICK AND PROCEED WITH LELLOS DRIFT 5 PICK UP AND PROCEED WITH SPOFU ROAD PICK UP AND PROCEED WITH R102 DIRECT TO PORT SHEPSTONE RANK AND LOAD BACK TO QOLOQOLO.				



### transport

Department: Transport **Province of KwaZulu-Natal** 

#### GAZETTE LGKZNG49-2023-MAR

**REGION: ALL** 

12.18 2209WC2206LS00055991 - QOLOQOLO TO DURBAN.

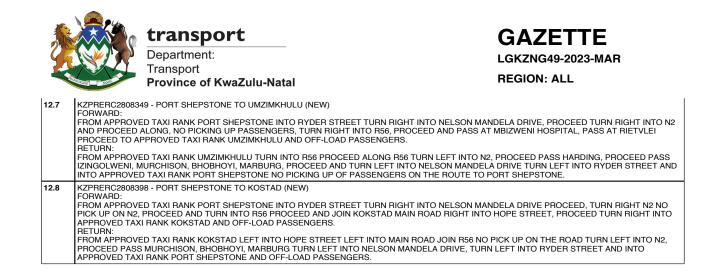
		FROM QOLOQOLO TAXI RANK PICK UP AND PROCEED WITH P197 ROAD, FROM P19 TO N2 FREEWAY PROCEEDING TO DURBAN JOYNER ROAD DROP OFF ONLY PROCEED TO M35 ROAD DROP OFF ONLY PROCEED WITH PROSPECTON ROAD JOINING OLD MAIN ROAD ISIPINGO JOINING M35 DROP OFF ONLY PROCEED TO R102 DROP OFF ONLY PROCEED WITH HIMALAYA ROAD DROP OFF ONLY PROCEED TO M4 FREEWAY TO DURBAN RANK IN WARWICK AVENUE AND RETURN USING M4 FREEWAY BACK TO N2 DIRECT AND RETURN TO KWA QOLOQOLO.	
1	12.19 2209WC2206LS00055995 - NOMOYI TO DURBAN		
		FROM NOMOYI /SNAGQU PICK UP AND PROCEED WITH D955 ROAD PICK UP PROCEED WITH LELLOS DRIFT 5 PICK UP A PROCEED WITH ROAD P75 PICK UP AND PROCEED WITH ROAD P197 INTO UMZINTO TAXI RANK, DROP OFF ONLY WITH ROAD P22 JOIN P23 ROAD INTO SCOTTBURGH TAXI RANK DROP OFF ONLY PROCEED WITH N2 FREEWAY INTO ISIPINGO DROP OFF ONLY, PROCEED WITH JOYNER ROADE DROP OFF ONLY PROCEED WITH M35 DROP OFF ONLY. CROSS PROSPECTON ROAD WITH RANA ROAD DROP OFF ONLY PROCEED WITH M35 DROP OFF ONLY CROSS PROSPECTON ROAD WITH RANA ROAD DROP OFF ONLY PROCEED.	
1	2.20	2209WC2209WC00055992 - QOLOQOLO TO TURTON	
		FROM QOLOQOLO PROCEED WITH P75 PICK UP AND PROCEED WITH LELLOS DRIFT 5 PICK UP PROCEED WITH SPOFU ROAD PICK UP AND PROCEED TO TURTON RANK AND LOAD BACK TO QOLOQOLO.	
_			

		transport		GAZETTE	
2		Department:			
		Transport			
	Allowing State	Province of KwaZulu-Natal		REGION: ALL	
1)	Application Nur	nber: APP0151384	2)	Gazette Number: LGKZNG49-2023-MAR	
3)	Applicant: SO G ID NO. 82051758 Association: M.		4)	Applicant Address: K 489 MABELE RD UMLAZI 4066	
5)	Existing Licence ID NO. 85031856	e Holder: SC GUMEDE 637084	6)	Existing Licence Holder Address: J 1162 UMLAZI T/SHIP UMLAZI 4031	
7)	Type of applicat	tion: NORMAL TRANSFER	8)	Operating Licence Number: LGKZN1203001022	
9)	Vehicle Type: M	IINIBUS	10)	1 X 15 (SEATED) + 0 (STANDING)	
11)	Region: NINGIZ	MU 2			
12.1	NO.1103, LEFT I	NTO ROAD NO.1204 AND PROCEED TO EZINDONGENI.		AD (UMLAZI STATION), ALONG NGQWELE ROAD, INTO ROAD	
12.2	MANGOSUTHU	049128 - FROM CORNER OF NGQWELE ROAD AND UKHOZI HIGHWAY, RIGHT INTO ROAD NO.1204, LEFT INTO ROAD NO HIGHWAY AND PROCEED TO EZINDONGENI.		MLAZI STATION), ALONG NGQWELE ROAD, LEFT INTO ITO ROAD NO.1403, LEFT INTOPHILA NDWANDWE ROAD, LEFT INTO	
12.3	NO.1103, RIGHT INTO MQANGAL	INTO MABHUDU ROAD, LEFT INTO MQANGALA ROAD, RIGH	IT INTO I IG MAPH	D (UMLAZI STATION), ALONG NGQWELE ROAD, INTO ROAD MAPHUTHA ROAD, AND RETURN ALONG MAPHITHA ROAD, LEFT UTHA ROAD, LEFT INTO MQANGALA ROAD, RIGHT INTO MABHUDA INDONGENI.	
12.4		049123 - 2. FROM CORNER NGQWELE ROAD AND UKHOZI R PROCEED TO CORNER OF ROAD 1202 AND MANGOSUTHU		ILAZI STATION), ALONG UKHOZI ROAD, LEFT INTO MANGOSUTHU Y (EZINDONGENI).	
12.5	MANGOSUTHU			ND (UMLAZI STATION), ALONG NGQWELE ROAD, RIGHT INTO LEFT INTO ROAD NO.1103, RIGHT INTO MANGOSUTHU HIGHWAY	
12.6	MANGOSUTHU ROAD, LEFT INT		/IPEVU R	AD (UMLAZI STATION), ALONG UKHOZI ROAD, RIGHT INTO OAD, LEFT INTOROAD NO.108075 AND RETURN, LEFT INTO MPEVU AD NO.1002, LEFT INTO ROAD NO.1103, RIGHT INTO MANGOSUTHU	
12.7	2202IR2202IR00 MANGOSUTHU	049127 - FROM THE CORNER OF NGQWELE ROAD AND UKH HIGHWAY, RIGHT INTO ROAD NO.1403, INTO ROAD NO.1203	iozi Roa , right	ND (UMLAZI STATION), ALONG NGQWELE ROAD, LEFT INTO INTO ROAD NO.1204 AND PROCEED TO EZINDONGENI.	
12.8		049130 - FROM CORNER OF NGQWELE ROAD AND UKHOZI HIGHWAY, LEFT INTO ROAD NO. 403, RIGHT INTO VENI YEN HIGHWAY.			
12.9	(A) EMAWELENI	049131 - FROM ALL THE ROUTES (1-) ABOVE INTO MANGOS D NO. 2003 AND PROCEED TO EMALWENI AND RETURN TO			
	(B) UMSHIYENI I LEFT INTO ROA OF THE ROUTES	D LEADING TO EMSHIYENI HOSPITAL DROPPING OFF AND I	PICKING	UP PASSENGERS AND RETURN TO UMLAZI STATION ALONG ANY	
				O REUNION STATION TO DROP OFF PASSENGERS AND RETURN II TAXI RANK.	
	RETURN: FROM EZIMBUZ	INI TAXI RANK, INTO ROAD NO 12 INTO VENI YENI, MANGOS	ОТНО Н	IGHWAY AND PROCEED ALONG ANY ROUTES (1-9) ABOVE.	
12.10	2202IR2206RK00	0049134 - UMLAZI TO PINETOWN.			
	11.1- VIA NEW G	GERMANY.			
	MANGOSUTHU HIGHWAY, N2 FREEWAY, N3 (WESTERN FREEWAY), M13, LEFT INTO EDEN ROAD, OFF-RAMP RIGHT INTO STAPLETON ROAD, LEFT INTO OLD MAIN ROAD, RIGHT INTO ESKIM ROAD, LEFT INTO SHEPSTONE ROAD, RIGHT INTO CROMPTON STREET, RIGHT INTO HILL STREET AND PROCEED TO TAXI RANK.				
	11.2- OLD MAIN	ROAD.			
		HIGHWAY, N2 FREEWAY, N3 WESTERN FREEWAY, M13 LEF D, LEFT INTO CROMPTON STREET, RIGHT INTO HILL STREE		DEN ROAD, OFF-RAMP RIGHT INTO STAPLETON ROAD, LEFT INTO ROCEED TO TAXI RANK.	
	11.3- WESTMEA	D.			
	ROAD, LEFT INT		INTO GII	IMOND ROAD, LEFT INTO WESTMEAD ROAD, RIGHT INTO ALBERT LITS ROAD, LEFT INTO RICHMOND ROAD, INTO OLD MAIN ROAD, TAXI RANK.	

		transport		GAZETTE
22		Department:		LGKZNG49-2023-MAR
		Transport Province of KwaZulu-Nata		REGION: ALL
12.11	FROM M4 (SOUT		.ES OFF-RAMP, RIGHT INTO SOUTH COAST ROAD, DNEY ROAD / WILLIAMS ROAD TO DALTON TAXI R	
	, ,	Y SOUTH COAST ROAD, WESLEY ROA	D, MAYDON ROAD, LEFT INTO MOORE ROAD, INTO	
	(V) CLAIRWOOD (A) CLAIRWOOD ROAD, LEFT INT	: VIA MONTCLAIR - MANGOSUTHU HIG	HWAY, LEFT OLD SOUTH COAST, LEFT INTO PENE NTO MONTCLAIR ROAD, RIGHT INTO WOOD ROAD ANGOSUTHU HIGHWAY UMLAZI	
			SOUTH COAST ROAD, RIGHT INTO SIRDAR ROAD,	, AND RETURN ALONG SOUTH COAST ROAD,
	RESTRICTION : COAST ROAD.	NO PICKING UP OF PASSENGERS WI	THIN THE MONTCLAIR ARE FROM ENTERING PEND	DLEBURY ROAD UNTIL REACHING SOUTH
	(VII) BLUFF			
	TARA ROAD INT ROAD LEFT INT	O GRAYS INN ROAD AND PROCEED F	EWAY), HIMALAYAS OFF- RAMP INTO SERVICES R NGHT INTO TARA ROAD, INTO RICHARDSON ROAD TO SOUTH COAST ROAD LEFT INTO SOUTH COAS RWARD ROUTE IN REVERSE.	) INTO WESELEY ROAD LEFT INTO LIGHTHOUSE
			IG THE ROUTE OTHER THAT THOSE DESTINATED	FOR UMLAZI.
12.12		· ·	9) ABOVE INTO MANGOSUTHU HIGHWAY THEN. PROCEED TO EMAWELENI AND RETURN TO UMLA:	ZU STATION ALONG ANY OF THE BOUTES
	ABOVE.			
		ENI HOSPITAL: LEFT INTO A ROAD LE. N ALONG ANY OF THE ROUTES ABOV	ADING TO EMSHIYENI HOSPITAL DROPPING OFF A E.	AND PICKING UP PASSENGERS AND RETURN TO
			II ROAD, INTO ROAD NO. 12, INTO OLD SOUTH CO/ COAST ROAD, INTO ROAD NO. 12 AND PROCEED	
	RETURN.			
	FROM EZIMBUZ		O VENI YENI, MANGOSUTHU HIGHWAY AND PROC	EED ALONG ANY OF ROUTES (1-9) ABOVE.
			GHT INTO WEST STREET, FIELD STREET, PINE STR	REET
		AVENUE TAXI RANK: INTO M4, LEFT II DLD ROAD, MARKET, SERVICE ROAD,	NTO MOORE ROAD, WARWICK AVENUE, ALICE STF UNIVERSITY AVENUE T/R.	REET, RIGHT INTO GREY STREET, PINE,
		D: WEST STREET, RIGHT INTO POINT T OR UNIVERSITY AVENUE TAXI RANI	ROAD, RIGHT INTO BAY TERRACE, RIGHT INTO SH K.	HEPSTONE STREET, LEFT INTO PINE STREET
	DRIVE, INTO UM	BILO ROAD, GALE STREET, MOORE F	LEFT EDWIN SWALES OFF-RAMP, RIGHT INTO SOL ROAD, RIGHT INTO SYDNEY ROAD / WILLIAMS ROA 9, LEFT INTO MOORE ROAD, INTOWILLIAMS ROAD /	D TO DALTON TAXI RANK. ALTERNATIVELY
	LEISCESTER RC	) VIA MONTCLAIR – MANGOSUTHU HI DAD, LEFT INTO KENYON HOWDEN RO	GHWAY, LEFT OLD SOUTH COAST ROAD, LEFT INT )AD, RIGHT INTO MONTCLAIR ROAD, RIGHT INTO V ST ROAD, MANGOSUTHU HIGHWAY UMLAZI.	
		) – MANGOSUTHU HIGHWAY, OLD SO ROAD, RIGHT INTO MANGOSUTHU HI	UTH COAST ROAD, SOUTH COAST ROAD, RIGHT IN GHWAY UMLAZI.	NTO SIRDAR ROAD, AND RETURN ALONG
	RESTRICTION : COAST ROAD.	NO PICKING UP OF PASSENGERS WI	THIN THE MONTCLAIR AREA FROM ENTERING PEN	NDLEBURY ROAD UNTIL REACHING SOUTH
	(VI) JACOBS:			
	RÓAD, RIGHT IN SOME ROUTE T (B).JACOBS VIA	ITO LERWICK ROAD, LEFT INTO CHAN O UMLAZI.	WAY), HIMALAYAS ROAD OFF-RAMP, RIGHT INTO E IBERLAIN ROAD, LEFT INTO BLUFF ROAD, LEFT IN DUTH COAST ROAD, RIGHT INTO HIMALAYAS ROA	TO SOUTH COAST ROAD OR RETURN ALONG
12.13		049122 - M.N.R. UMLAZI WEST TAXI AS	SSOCIATION.	
	DURBAN METRO	D-DURBAN METRO.		
		ITO UKHOZI ROAD, LEFT INTO MANGO	ZI ROAD (UMLAZI STATION) ALONG NGQWELE ROA DSUTHU HIGHWAY AND PROCEED TO CNR RD 1203	



		transport		GAZETTE		
Q		Department:		LGKZNG49-2023-MAR		
4		Transport Province of KwaZulu-Natal		REGION: ALL		
1)	Application Nur	nber: APP0151437	2)	Gazette Number: LGKZNG49-2023-MAR		
3)		HLASENYUKA INVESTMENTS	4)	Applicant Address:		
	ID NO. 2018/597 Association: ZA	062/07 MOKUHLE TAXI ASSSOCIATION (PORT SHEPS)		20 PIGEON DRIVE YELLOWWOOD PARK 4004		
5)	Existing Licence Holder: NOT APPLICABLE ID NO. NOT APPLICABLE			Existing Licence Holder Address: NOT APPLICABLE		
7)	Type of application	tion: NEW OPERATING LICENCE	8)	Operating Licence Number: NOTAVAILABLE		
9)	Vehicle Type: N	IINIBUS	10)	1 X 15 (SEATED) + 0 (STANDING)		
11)	Region: UGU-O	GWINI				
12.1	FORWARD ROU FROM APPROVI INTO REYNOLD PROCEED ALON AMANZIMTOTI / AT ISIPINGO, RE ALONG M4 AND RANK 61A ON B RETURN ROUTE FROM APPROVI STREET AND TU ALONG N2 PASS STREET LEFT IN	ED TAXI RANK PORT SHEPSTONE PROCEED ALONG RYDER S STREET PROCCED AND TURN LEFT INTO CONNER STREE IG R102 AFTER MHLUNGWA BRIDGE TURN RIGHT TO JOIN I IND TURN LEFT INTO M4, PROCEED ALONG N2 AND TURN L EUNION, MEGA CITY, WEMA AND PROCEED ALONG ANF TUR CROSS SMITH (ANTON LEMBEDE STREET), CROSS WEST S ROOK STREET OFF-LOAD PASSENGERS. E ED TAXI RANK 61A BROOK STREET PROCEED AND JOIN WE JRN RIGHT INTO SMITH STREET (ANTON LEMBEDE) PROCE J UNTHWALUME, PROCEED TURN LEFT INTO RID2, PROCEI	ET, PROC N2, PROC EFT INTC RN RIGH STREET ( ST STRE ED TURN ED PASS REET TU	TURN LEFT INTO DENIS SHEPSTONE STREET AND TURN RIGHT IEED AND TURN RIGHT INTO AIKEN STREET JOIN R102 NORTH, SEED ALONG AND PASS SCOTTBURGH, PASS UMKOMAS, PASS 0 M4 OR TURN LEFT INTO JOINER ROAD, PROCEED AND OFF-LOAD I INTO HIMALAYA ROAD AND TURN LEFT JOIN M4 PROCEED DR PIXLEY KASEME) AND JOIN BROOK STREET, PROCEED TO ET (DR PIXLEY KASEME) AND PROCEED TURN RIGHT INTO BROAD I LEFT TO M4 SOUTH PROCEED AND JOIN N2 SOUTH, PROCEED HIBBERDENE PROCEED ALONG R102 TURN RIGHT INTO AIKEN RN LEFT INTO DENIS SHEPSTONE TURN RIGHT INTO RYDER N THE ROAD BEFORE DESTINATION.		
12.2	2 KZPRERC2808055 - PORT SHEPSTONE TO UMTATA FORWARD ROUTE: FROM PORT SHEPSTONE TAXI RANK TURN RIGHT INTO MANDELA DRIVE, PROCEED AND TURN RIGHT INTO N2, PROCEED ALONG PASS IZINGOLWENI, HARDING, LEFT INTO N2 PASS KOKSTAD, PASS MT AYLIFF, QUMBU, TSOLO, MT FRERE PROCEED TO UMTATA INTO MADEIRA STREI RIGHT INTO UMTATA TAXI RANK. RETURN: FROM APPROVED TAXI RANK IN UMTATA TURN LEFT INTO MADEIRA STREET TURN RIGHT INTO N2 PROCEED ALONG N2 PASS MOUNT FRERE, TSOLO, QUMBU, MT AYLIFF, KOKSTAD, HARDING, IZINGOLWENI, MURCHISTON, BOBOYI AND PROCEED, TURN LETT INTO MANDELA DRIVE, PROCE AND TURN LEFT INTO RYDER STREET INTO APPROVED TAXI RANK IN PORT SHEPSTONE AND OFF-LOAD.					
12.3	FORWARD ROU FROM APPROVI INTO REYNOLD INTO N2 PROCE VOSLOORUS, P RETURN: FROM APPROVI N3 AND TURN R TURN RIGHT IN	ED TAXI RANK IN PORT SHEPSTONE PROCEED ALONG RYD S STREET, TURN LEFT INTO CONNOR STREET TURN RIGH ED AND TURN LEFT INTO R603, PROCEED AND TURN RIGH ROCEED INTO HARROW ROAD, ANDERSON STREET TO WA ED TAXI RANK IN WANDERERS STREET TAXI RANK IN JOHA IGHT INTO R603 TO UMBUMBULU TURN RIGHT INTO N2, PR	INTO AII T INTO N NDEREF NNESBU OCCED / T INTO F	IS STREET INTO TAXI RANK IN JOHANNESBURG. RG PROCEED TO N3, PROCEED TO PIETERMARITZBURG ALONG ALONG AND TURN LEFT INTO R102 PASS HIBBERDENE, PROCEED REYNOLDS STREET LEFT INTO DENIS SHEPSTONE STREET RIGHT		
12.4	<ul> <li>KZPRERC2808153 - PORT SHEPSTONE TO UMZINTO FORWARD ROUTE:</li> <li>FROM APPROVED TAXI RANK IN PORT SHEPSTONE PROCEED ALONG RYDER STREET TURN LEFT INTO DENIS SHEPSTONE STREET, PROCEED AL TURN RIGHT INTO WOLLY STREET AND TURN LEFT INTO CONNOR STREET AND TURN RIGHT INTO AIKEN STREET, PROCEED TURN LEFT INTO RI PROCEED AND TURN RIGHT INTO NO NO NOTH PROCEED AND TURN LEFT ISEZELA ROAD, PROCEED ALONG, PASS EMALANGENI, PROCEED STRAIG TURN RIGHT INTO APPROVED TAXI RANK AT UMZINTO.</li> <li>RETURN:</li> <li>FROM APPROVED TAXI RANK INTO UMZINTO TURN LEFT INTO UMZINTO MAIN ROAD, PROCEED ALONG INTO SEZELA ROAD, TURN RIGHT INTO N SOUTH PROCEED AND PASS EFAFA, MTHWALUME, HIBBERDENE, PROCEED ALONG R102 TURN RIGHT INTO AIKEN STREET AND TURN LEFT INTO CONNOR STREET AND TURN RIGHT INTO WOOLY STREET AND LEFT INTO DENIS SHEPSTONE STREET TURN RIGHT INTO RYDER STREET STRAIG</li> </ul>					
12.5	INTO APPROVED TAXI RANK IN PORT SHEPSTONE AND OFF-LOAD. 5 KZPRERC2808202 - PORT SHEPSTONE TO LUSIKISIKI (NEW) FORWARD: FROM APPROVED TAXI RANK PORT SHEPSTONE ALONG RYDER STREET TURN RIGHT INTO NELSON MANDELA DRIVE, PROCEED TURN LEFT INTO QUALITY STREET, PROCEED TURN RIGHT INTO OSCAR NERO STREET AND TURN LEFT N2, PROCEED ALONG R61 NO PICK UP ON THE ROAD, PASS AT BHUKUZINI PROCEED AND APSS AT NHLEZT, FLAGSTAFF, PLANGWENI, NKONZO, MAGWAMBU, PHAMATHOU, THANDATHO, SAINT ELIZABETH HOSPITAL PROCEED, TURN LEFT INTO APPROVED TAXI RANK LUSIKISIKI. RETURN: FROM APPROVED TAXI RANK LUSIKISIKI TURN LEFT INTO R61 NO PICK UP ON THE ROAD, PROCEED ALONG R61 NO PICK UP AT FLAGSTAFF, BIZAN/ PROCEED AND PASS AT REBOUDT, LUKHOLO, PELEPELE, SEAVIEW, PORT EDWARD, TONGASI, SOUTH BROOM TURN RIGHT INTO ALFODAVE TURN LEFT INTO R620, PASS MARGATE, PASS SHELLY BEACH TURN LEFT INTO R102 TOTAH ROAD TURN RIGHT INTO ALFODAVE TURN LEFT INTO R620, PASS MARGATE, PASS SHELLY BEACH TURN LEFT INTO R04 DUALITY STREET, TURN RIGHT INTO NELSON MANDELA DRIVE, PROCEED AND TURN RIGHT INTO OSCAR NERO STREET TURN LEFT INTO QUALITY STREET, TURN RIGHT INTO NELSON MANDELA DRIVE, PROCEED AND TURN LEFT INTO RYDER STREET INTO APPROVED TAXI RANK PORT SHEPSTONE AND OFF-LOAD. CONDITION: THERE IS NO PICK UP IN MARGATE ON ROVED TAXI RANK PORT SHEPSTONE AND OFF-LOAD.					
12.6	FORWARD: FROM APPROVI QUALITY STREE TURN LEFT INTO REDOUBT, PELE RETURN: FROM APPROVI RANK LEFT INTO	ET AND RIGHT INTO NELSON MANDELA DRIVE, PROCEED TU D N2, PROCEED AND TURN RIGHT INTO R61 NO PICK UP OF EPELE, PROCEED ALONG R61 AND LEFT INTO APPROVED T ED TAXI RANK BIZANA INTO R61 PROCEED ALONG R61 NO F	JRN LEF PASSEN AXI RAN PICKING ND TURN	UP PASSENGERS BEFORE REACHING PORT SHEPSTONE TAXI I LEFT INTO QUALITY STREET, PROCEED TURN RIGHT INTO		



		transport		CAZETTE
25		transport Department:		GAZETTE
2		Transport		LGKZNG49-2023-MAR
	ANALISIAN SALAR	Province of KwaZulu-Natal		REGION: ALL
1)	Application Nun	nber: APP0151470	2)	Gazette Number: LGKZNG49-2023-MAR
3)	Applicant: DMN ID NO. 2017/383 Association: LA		4)	Applicant Address: 32 TIVOLI GARDENS MOBENI HEIGHTS 4092
5)	Existing Licence Holder: MA MNCUBE ID NO. 8409126392088		6)	Existing Licence Holder Address: 32 TIVOLI GARDENS MOBENI HEIGHTS 4092
7)	Type of applicat	tion: NORMAL TRANSFER	8)	Operating Licence Number: LGKZN1203001707
9)	Vehicle Type: M	INIBUS	10)	1 X 15 (SEATED) + 0 (STANDING)
11)	Region: NINGIZ	MU 2		
12.1	2202IW2206LS00	0053719 - LAMONTVILLE TO DURBAN		
	KULU STREET, O INKOSI ALBERT TURNING RIGHT	GWALA STREET, RIGHT INTO HULL ROAD, INTO PENDLEBUF LUTHULI FREEWAY (M4), LEFT INTO MOORE ROAD OFF-RAN INTO TOMATO HALL TAXI RANK IN WARWICK AVENUE.	ay road Mp, alo	IGO ROAD, TURN LEFTHULL ROAD, RIGHT KAULA ROAD, LEFT TO , INTO HIMALAYAS ROAD, TURN LEFT INTO THE ON-RAMP TO NG MOORE ROAD, RIGHT INTO WARWICK AVENUE AND PROCEED DIDIERS WAY AND PROCEED TO SOLDIERS WAY TAXI RANK.
	ALTERNATIVE (1 INTO PINE STRE LEFT INTO LEOF	I) (M4), RIGHT INTO WEST STREET, RIGHT INTO POINT ROAI EET, RIGHT INTO FIELD STREET AND PROCEED TO SOLDIER	D, RIGH S WAY RVICE R	T INTO BAYTERRACE, RIGHT INTO SHEPSTONE STREET, LEFT TAXI RANK. ALONG PINE STREET, RIGHT INTO RUSSELL STREET, OAD BEHIND ENGLISH MARKET AND PROCEED TO TOMATO HALL
	3. SWINTON ROAD (S.J. SMITH HOSTEL) TO DURBAN FROM SWINTON ROAD RANK EITHER ACROSS TO LEICESTER ROAD, RIGHT GRIMSBY ROAD JOIN SOUTH COAST ROAD, OR RIGHT PENDLEBURY ROAD, LEFT TO SOUTH COAST ROAD, LEFT M7, RIGHT SARNIA ROAD, RIGHT UMBILO ROAD, RIGHT BEREA ROAD, LEFT WARWICK AVENUE, RIGHT ALICE STREET, RIGHT SOLDIERS WAY, TURN LEFT TO COMMERCIAL ROAD, RIGHT INTO WALNUT ROAD, RIGHT INTO PINE STREET, RIGHT INTO FIELD STREET, AND PROCEED TO SOLDIERS WAY TAXI RANK OR TOMATO HALL TAXI RAN USING ALTERNATIVE ROUTE (1) ABOVE. RETURN JOURNEY. DURBAN TO LAMONTVILLE TOMATO HALL TAXI RANK (WARWICK AVENUE) WEST STREET, RIGHT INTO WILLIAMS ROAD, LEFT INTO MOORE ROAD, INTO INKOSI ALBERT LUTHULU FREEWAY (M4), LEFT INTO HIMALAYAS ROAD, OI RAMP, RIGHT INTO HIMALAYAS ROAD, INTO PENDLEBURY ROAD, INTO HULL ROAD AND PROCEED TO LAMONTVILLE USING ROUTE (1) OR (4) IN REVERSE.			FROAD, LEFT M7, RIGHT SARNIA ROAD, RIGHT UMBILO ROAD, ERS WAY, TURN LEFT TO COMMERCIAL ROAD, RIGHT INTO EED TO SOLDIERS WAY TAXI RANK OR TOMATO HALL TAXI RANK ILLE TOMATO HALL TAXI RANK (WARWICK AVENUE) WEST ERT LUTHULU FREEWAY (M4), LEFT INTO HIMALAYAS ROAD, OFF-
12.2	2202IW2202IU00	053720 - LAMONTVILLE TO MEREBANK		
	FROM LAMONTVILLE / GIJIMA / MATHEBULA ROAD, JOIN LUSHEZI ROAD, TURN LEFT INTO HADEBE STREET, RIGHT INTO MBHELE STREET AND JOING MHLONGO ROAD, LEFT INTO HULL ROAD OR RIGHT INTO KAULA ROAD, LEFT INTO KULU STREET, LEFT INTO GWALA STREET, RIGHT INTO HULL ROA AND INTO PENDLEBURY ROAD, TURN LEFT INTO LEICESTER ROAD, LEFT INTO CREWE ROAD, DROP OFF AND BACK TO LEICESTER ROAD, LEFT INTO PENDLEBURY ROAD, LEFT INTO SOUTH COAST ROAD, LEFT INTO GRIMSBY ROAD, ALEFT INTO LEICESTER, RIGHT INTO GRIMSBY ROAD, RIGHT INTO SOUTH COAST ROAD AND PROCEED TO AN APPROVED TAXI RANK ON SOUTH COAST ROAD.			
	INTO MOORE RO		ТО НІМА	CK AVENUE) WEST STREET, RIGHT INTO WILLIAMS ROAD, LEFT ALAYAS ROAD, OFF RAMP, RIGHT INTO HIMALAYAS ROAD, INTO /ERSE
	SOLDIERS WAY,	, RIGHT INTO PINE STREET, LEFT INTO BROAD STREET, RIG	HT INTO	SMITH STREET INTO INKOSI ALBERT LUTHULI FREEWAY (M4)
				IAMS ROAD, LEFT INTO MOORE ROAD, INTO INKOSI ALBERT AD, PENDLEBURY ROAD, INTO HULL ROAD AND PROCEED TO
12.3	2206LS2202IW00	0053721 - SOLDIER'S WAY TAXI RANK TO LAMONTVILLE.		
	(M4) FIELD STRE LUTHULI (M4) LE LAMONTVILLE U	EET, LÉFT INTO LEOPOLD STREET, LEFT INTO MARKET ROA EFT INTO HIMALAYA ROAD OFF-RAMP, RIGHT INTO HIMALAY ISING ROUTES (1) OR (4).	D, INTO	AT INTO SMITH STREET INTO INKOSI ALBERT LUTHULI FREEWAY WILLIAMS ROAD, LEFT INTO MOORE ROAD INTO INKOSI ALBERT D, PENDLEBURY ROAD INTO HULL ROAD AND PROCEED TO
12.4	2206LS2206LS00 FROM LAMONT	)053882 - CHARTER SERVICE /ILLE TAXI RANK TO POINT WITHIN THE PROVINCE OF KZN (	ONLY. N	O PICKING UP OR SETTING DOWN OF PASSENGERS EN ROUTE.

1		transport		GAZETTE	
2		Transport		LGKZNG49-2023-MAR	
	AN ADDREEDE MARK	Province of KwaZulu-Natal		REGION: ALL	
1) 3)	Applicant: GB Z ID NO. 62030708		2) 4)	Gazette Number: LGKZNG49-2023-MAR Applicant Address: 44 STRAWBERRY ROAD NEWLANDS WEST	
5)	Existing Licenc ID NO. 6702115	e Holder: SR ZULU 350089	6)	4037 Existing Licence Holder Address: P O BOX 76242 MARBLE RAY, NEWLANDS WEST DURBAN, KWA ZULU NATAL KWA-ZULU NATAL 4035	
7)	Type of application	tion: DECEASED TRANSFER AND NEW OPERATING	8)	Operating Licence Number: LKNKZN0131387	
9)	Vehicle Type: N		10)	1 X 9-16 (SEATED) + 0 (STANDING)	
11) 12.1	Region: GREAT	ER NORTH			
12.1	FROM KWA-MAS ALONG THE WE INTO COMMERC FROM COMMER FROM SOLDIER	SHU TAXI RANK, INTO MALANDELA ROAD, INTO INANDA ROA STERN FREEWAY (N3), LEFT INTO BEREA ROAD NORTH, INI CIAL, LEFT INTO FIELD STREET TO SOLDIER'S WAY TAXI RAN ICIAL ROAD, TURN RIGHT INTO GARDNER STREET, RIGHT IN	to old NK. Ito pin	INANDA HIGHWAY, RIGHT INTO N2, INTO WESTERN FREEWAY (N3) DUTCH ROAD, ALICE STREET, RIGHT INTO GREY STREET, LEFT E STREET TO WESTERN FREEWAY. T, TO CANNONGATE ROAD, INTO WESTERN FREEWAY (N3), INTO	
12.2		0048164 - FROM KWAMASHU SECTIONS C,D,& B,K & J AND L	& M TO	DURBAN	
	2.1 C, D & B:				
	ROAD, INTO INA	D, RIGHT INTO ISIGWEGWE ROAD, INTO ISIPINGO ROAD, LEF INDA HIGHWAY, RIGHT INTO N2, INTO WESTERN FREEWAY ( ALICE STREET, RIGHT INTO GREY STREET, LEFT INTO COMM	N3) ALC	AMANZIMTOTI ROAD, LEFT INTO MALANDELA ROAD, INTO INANDA DNG WESTERN FREEWAY (N3), LEFT TO BEREA ROAD NORTH, OLD ., LEFT INTO FIELD TO SOLDIER'S WAY TAXI RANK.	
	ALTERNATIVEL	Υ.			
	FROM COMMER	CIAL ROAD, RIGHT GARDNER STREET, RIGHT INTO PINE ST	REET IN	ITO WESTERN FREEWAY.	
	ALTERNATIVEL	Υ.			
		0AD, M25, N2, INTO WESTERN FREEWAY (N3).			
	MKHIWANE ROA RIGHT INTO N2	AD, RIGHT INTO NYALA ROAD, INTO UNDLONDLO ROAD, RIG	HT INTO	T INTO MPANGELE ROAD, LEFT INTO MCAKA ROAD, LEFT INTO MALANDELA ROAD, INANDA ROAD, INTO INDANDA HIGHWAY, FREEWAY (N3), LEFT TO BEREA ROAD NORTH,INTO OLD DUTCH NTO FIELD, TO SOLDIER'S WAY TAXI RANK.	
	ALTERNATIVEL	Y			
	FROM COMMER	CIAL ROAD, RIGHT INTO GARDNER STREET, RIGHT INTO PI	NE STRI	EET TO WESTERN FREEWAY.	
	ALTERNATIVEL	Y.			
		DAD, M25, N2, INTO WESTERN FREEWAY (N3).			
	MALANDELA RO FREEWAY (N3),		O N2 W	TO ZULU ROAD, LEFT INTO NTOMBELA ROAD, RIGHT INTO ESTERN FREEWAY (N3) EAST BOUND, ALONG TO WESTERN BHT INTO GREY STREET, LEFT INTO COMMERCIAL, LEFT INTO	
	ALTERNATIVEL	Y.			
	FROM COMMER	ICIAL ROAD, RIGHT INTO GARDNER STREET, RIGHT INTO PI	NE STRI	EET TO WESTERN FREEWAY.	
	ALTERNATIVEL	Υ.			
	MALANDELA RO	AD, M25, N2, INTO WESTERN FREEWAY (N3).			
	ALTERNATIVEL	Υ.			
	MAKHATHINI RO WESTERN FREE	DAD, LEFT INTO MLANGENI ROAD, LEFT INTO NTOMBELA RO	AD INT( 3), LEFT	2, RIGHT INTO SIBISI ROAD, INTO MKHWANAZI ROAD, LEFT INTO D INANDA ROAD, INTOINANDA HIGHWAY, RIGHT INTO N2 INTO TO BEREA ROAD NORTH, INTO OLD DUTCH ROAD, ALICE STREET, 2 SOLDIER'S WAY TAXI RANK.	
	ALTERNATIVEL	Υ.			
		ICIAL ROAD, RIGHT INTO GARDNER STREET, RIGHT INTO PI	NE STRI	EET TO WESTERN FREEWAY.	
	MALANDELA ROAD, M25, N2 INTO WESTERN FREEWAY (N3).				

		transport	GAZETTE
2		Department:	
		Transport	
	ANALISANCE SALAR	Province of KwaZulu-Natal	REGION: ALL
12.3	2206UW2206RK0	00048168 - KWA-MASHU TO PINETOWN	
	MALANDELA RO	AD, LEFT INTO BHEJANE ROAD, ALONG	PROVED TAXI RANK IN PINETOWN VIA BESTER, CROSSROADS DIRECT AND RETURN.ALONG BHEJANE ROAD, LEFT INTO SIBISI ROAD, RIGHT INTO NYALA ROAD, RIGHT INTO BHUNGEZI ON- RAMP AND PROCEED TO BESTER'S TAXI RANK.
		ELA ROAD, LEFT INTO BHEJANE ROAD, ROSSROADS TAXI RANK.	RIGHT INTO ZULU ROAD, LEFT INTO NTOMBELA ROAD, LEFT INTO MALANDELA ROAD AND
	INTO THE N2, RI	AT KWA-MASHU STATION ALONG ANY GHT INTO M19, ALONG THE M19, INTO S ET AND PROCEED TO THE TAXI RANK.	OF THE ROUTES ABOVE INTO AND ALONG MALANDELA ROAD, INTO INANDA ROAD, RIGHT T.JOHN AVENUE, RIGHT INTO OLD MAIN ROAD (M31), LEFT INTO CROMPTON ROAD, RIGHT
12.4		00048169 - KWA-MASHU TO STANGER	
	ALONG MALAND	ELA ROAD, RIGHT INTO M25, LEFT INTO	JVED TAXI RANK IN STANGER TO VERULAM THE N2, ALONG THE N2 LEFT INTO M41, ALONG THE M41 RIGHT INTO WICK STREET, LEFT HT INTO R102, PROCEED ALONG R102, PROCEED ALONG R102 TO STANGER DIRECT AND
12.5	2206UW2206RK0	00048170 - KWA-MASHU TO PINETOWN	
10.0	INTO OLD MAIN	ROAD (M31), LEFT INTO CROMPTON STR	NGHT INTO THE M19, ALONG M19,LEFT INTO SHEPSTONE ROAD, INTO BEVISS ROAD, RIGHT IEET, RIGHT INTO HILL STREET AND PROCEED TO THE TAXI RANK IN HILL STREET.
12.6		10048172 - KWA-MASHU TO VERULAM	
	R102, ALONG R1 R102, ALONG R1	02, RIGHT INTO WICKS STREET, LEFT IN 02, RIGHT INTO NORTHERN DRIVE, RIGH O BHUNGEZI ROAD, LEFT INTO NYALA, F	UNSLET ROAD, RIGHT INTO ABERDARE DRIVE, LEFT INTO PHOENIX HIGHWAY, LEFT INTO ITO IRELAND STREET, RIGHT INTO MOSS STREET RIGHT INTO WICKS STREET, LEFT INTO HT INTO PHOENIX HIGHWAY, RIGHT INTO INDUSTRIAL PARK ROAD, INTO NTUZUMA ACCESS RIGHT INTO BHEJANE ROAD AND PROCEED TO THE RANK ON MALANDELA ROAD AT KWA-
12.7	2206UW2206M10	00048173 - KWA-MASHU TO POINT	
	ROAD, RIGHT IN	TO BRICKHILL ROAD, INTO POINT ROAD	
		OM POINT ROAD, RIGHT INTO BAY TERH MALANDELA ROAD, INTO KWA-MASHU T	ACE ROAD, RIGHT INTO STANGER STREET, INTO ARGYLE ROAD, INTO UMGENI ROAD, INTO AXI RANK.
12.8	2206UW2206UJ0	0048174 - KWA-MASHU TO KWA-MASHU	BD
	ROAD, LEFT INT PHEPHELO ROA	O SIKHINDI ROAD, LEFT INTO GIYA ROAI D, RIGHT INTO MQHINO ROAD, RIGHT IN D, INTO SIGWEGWE ROAD, INTO UMSUN	(UMSUNDUZI ROAD) INTO AMANZIMTOTI ROAD, UBUBANE ROAD, LEFT INTO ISIHLABELELO D, RIGHT INTO ITO THABATHA ROAD, RIGHT INTO SIKHINDI ROAD AND BACK TO ISIHLABELELO ROAD, VIA DUZI ROAD TO KWA-MASHU TAXI RANK (UMSUNDUZI RANK) AND BACK WITH THE SAME
12.9	2206UW2206UW	00048175 - CROSSROADS TO KWA-MASH	ΗU
	RIGHT INTO AMA	ANZIMTOTI ROAD, RIGHT INTO ISIPINGO	ELA ROAD, INTO UBUBANE ROAD, RIGHT INTO SIGWEGWE ROAD, LEFT INTO INGOME ROAD, ROAD AND RETURN BACK ALONG THE SAME ROUTE.
	LUTHULI ROAD,		ON VIA MALANDELA ROAD, RIGHT INTO NTOMBELA ROAD, RIGHT INTO ZULU ROAD, LEFT INTO NTO HLOBANI ROAD, LEFT INTO BHEJANE ROAD INTO KWA-MASHU TAXI RANK (MALANDELA
12.10	2206UW2206UD0	00048176 - KWA-MASHU TOWNSHIP TO K	WA-MASHU L & M
		SHU TO CROSSROADS.	
			LA ROAD, LEFT INTO BHEJANE ROAD, RIGHT INTO HLOBANE ROAD, LEFT INTO NDLONDLO AD, LEFT INTO NTOMBELA ROAD INTO MALANDELA ROAD (CROSSROAD TAXI RANK).
	10.2 FROM KWA-	MASHU TO M SECTION (NHLUNGWANE)	L.
			EFT INTO BHEJANE ROAD, LEFT INTO NYALA ROAD LEFT INTO MPUKANE ROAD, RIGHT INTO ITUZUMA ACCESS ROAD, RIGHT INTO M25, INTO BESTER TAXI RANK AND RETURN ALONG THE
	10.3 FROM KWA-	MASHU TO BESTER	
			ELA ROAD, INTO BHEJANE ROAD, LEFT INTO SIBISI ROAD, RIGHT INTO NYALA ROAD, RIGHT AD, TO BESTER RANK AND RETURN ALONG THE SAME ROUTE.
	10.4 FROM KWA-	MASHU TO L SECTION	
		XI RANK INTO MALANDELA ROAD, INTO I O IMBONDWE ROAD, LEFT INTO PHITHI	BHEJANE ROAD, LEFT INTO NYALA ROAD, INTO MBONDWE ROAD,RIGHT INTO INGCEBO ROAD,DIRECT AND RETURN.
	10.5 FROM KWA-	MASHU TAXI RANK TO N SECTION.	
			, INTO BHEJANE ROAD, LEFT INTO NYALA ROAD, INTO UNDIYAZANA DRIVE, LEFT INTO INTO UMATHINTA DRIVE, LEFT INTO IBOHLOLOLO DRIVE, AND RETURN ALONG THE SAME
	10.6 KWA-MASH	U TAXI RANK TO K & J.	
		ROAD, LEFT INTO QOPHAMUTHI ROAD,	, RIGHT INTO MKHIWANE ROAD, LEFT INTO MCAKA ROAD, RIGHT INTO MPANGELE ROAD, LEFT LEFT INTO SAGWACA ROAD, RIGHT INTO NKONJANE ROAD LEFT INTO MALANDELA ROAD,



## transport

Department: Transport Province of KwaZulu-Natal



**REGION: ALL** 

12.11

2206UW2206UW00049427 - CONDITIONS: 1. PASSENGERS MAY BE PICKED UP AND /OR SET DOWN ONLY AT DESIGNATED TAXI RANKS OR TAXI STOPS, WHICH SHALL EXCLUDE BUS STOPS. 2. ENTRY OR RANKING ON PRIVATE PROPERTY IS NOT PERMITED WITHOUT THE WRITTEN PERMISSION OF THE LANDLORD, A COPY OF WHICH MUST

22 ENTRY OF BANKING OF THIS HOT FERTILIS WOTFERMITED WITHOUT THE WITH TEXT ELIMISSION OF THE EMPLOYED, MOST TO THIS HILD WITHOUT HAVING ENTERED INTO AN AGREEMENT WITH OTHER OPERATORS ON A COMMON ROUTE AS CONTEMPLATED BY SECTION 88(2)(B)OF ACT 22 OF 2000, THE PICKING UP OR SETTING DOWN OF PASSENGERS ON SUCH ROUTE IS NOT PERMITTED. A COPY OF SUCH AGREEMENT MUST

4. A RANKS, WHETHER ON-STREET OR OFF-STREET, ONLY THE TAXIS THAT CAN BE ACCOMODATED IN THE DEMARCATED AREA MAY OCCUPY THE

 A HANKS, WHETHER ON STREET OR OFF-STREET, ONLY THE TAXIS THAT CAN BE ACCOMODATED IN THE DEMARCATED AREA MAY OCCUPY THE RANK, EXCESS VEHICLES MUST HOLD ELSEWHERE.
 S. RANK PERMITS OR LETTERS OF AUTHORITY MUST BE PRODUCED IN RESPECT OF ALL RANKS IN MUNICIPAL AREA, IN PARTICULAR MAJOR TOWNS AND CITIES AND IN PARTICULAR INTER-PROVINCIAL DESTINATIONS.
 THE ALLOCATION OF ANY ROUTE OR PORTION OF A ROUTE IS SUBJECT TO THE CONDITION THAT IT HAS BEEN APPROVED AND ALLOCATED IN GOOD FAITH AND THAT SUCH ROUTE WILL BE INVALID SHOULD IT TRANSPIRE THAT THE ROUTE OR PORTION THEREOF WILL, OR HAS CAUSED CONFLICT DUE TO IT HAVING BEEN APPROVED BASED ON INCORRECT OR FALSE INFORMATION SUPPLIED TO THE BOARD OR AS A RESULT OF AN ERRORS. IN SUCH INSTANCE THE OPERATING LICENCE MUST BE REFURNED TO THE BOARD FOR CORRECTION. THE VEHICLE MUST BE COVERED BY MOTOR VEHICLE INSURANCE AS WELL AS PERSONAL LIABILITY INSURANCE

		transport		CAZETTE		
2		transport Department:		GAZETTE LGKZNG49-2023-MAR		
		Transport		REGION: ALL		
	ANALYSIA AND ANALYSIA	Province of KwaZulu-Natal		REGION: ALL		
1)		nber: APP0151552	2)	Gazette Number: LGKZNG49-2023-MAR		
3)	Applicant: JM M ID NO. 51091003	316086	4)	Applicant Address: P.O BOX 436		
	Association: NO	QUTHU DISTRICT PIONEERS TAXI ASSOC.		NQUTHU		
5)	Existing Licence ID NO. NOT APF	e Holder: NOT APPLICABLE PLICABLE	6)	3135 Existing Licence Holder Address: NOT APPLICABLE		
7)	Type of applicat	tion: NEW OPERATING LICENCE	8)	Operating Licence Number: LGKZN0203000211		
9)	Vehicle Type: M		10)	1 X 15 (SEATED) + 0 (STANDING)		
11) 12.1	Region: UMZIN					
	1. PASSENGERS 2. ON THE INBOI PASSENGERS M 3. ON THE RETU 4. ENTRY OR RA MUST BE SUPPL 5. WITHOUT HAN (B) OF ACT 22 O BE SUPPLIED TO 6. AT RANK, SW THE RANK, EXC 7. RANK PERMIT PARTICULAR M/ 8. THE VEHICLE 9. THE ALLOCAT GOOD FAITH AN DUE TO IT HAVII SUCH INSTANCE	UND TRIP TO DURBAN, PIETERMARITZBURG, EMPA IAY BE PICKED UP ON ROUTE FROM LEAVING THE IRN TRIP TO NQUTHU, NO PASSENGERS MAY BE S NIKING ON PRIVATE PROPERTY IS NOT PERMITTEI LIED TO THE BOARD BEFORE UPLIFTING THE OPEF /ING ENTERED INTO AN AGREEMENT WITH THE OT F 2000, PICKING UP OR SETTING DOWN OF PASSE O THE BOARD OR OFF-STREET, ONLY THE ' ESS VEHICLES MUST HOLD ELSEWHERE AT DESIG S OR LETTERS OF AUTHORITY MUST BE PRODUCI AJOR TOWNS AND CITIES AND IN PARTICULAR IN F MUST BE COVERED BY MOTOR VEHICLE INSURAN 'ION OF ANY ROUTE OR PORTION OF HE ROUTE IS ID SUCH ROUTE WILL BE INVALID SHOULD IT THAN NG BEEN APPROVED BASED ON INCORRECT OR F, E THE OPERATING LICENCE MUST BE RETURNED I	ANGENI, NEWCAS MAGISTERIAL OF ET DOWN UNTIL I D WITHOUT THE L ARTING LICENCE THER OPERATOR NGERS ON SUCH TAXIS THAT CAN SMATED HOLDING ED WHEN UPLIFT RESPECT OF INTE SUBJECT TO TH ISPIRE THAT THE ALSE INFORMATI	ING, IN RESPECT OF ALL RANKS IN MUNICIPAL ARREARS, IN R-PROVINCIAL DESTINATIONS. PERSONAL LIABILITY INSURANCE. E CONDITION THAT HAS BEEN APPROVED AND ALLOCATED IN ROUTE OR PORTION THEREOF WILL, OR HAS CAUSED CONFLICT ON SUPPLIED TO THE BOARD, OR AS A RESULT OF AN ERROR. IN		
12.2		0050412 - GRACE SUB TO NZIMANDE UB RANK, INTO AND ALONG P54, INTO R34, RIGHT	INTO P251 AND P	ROCEED TO NZIMANDE MINE AND RETURN.		
12.3		0050413 - GRACE SUB TO NZIMANDE UB RANK, INTO AND ALONG P54, INTO R34, RIGHT	INTO P251 AND P	ROCEED TO NZIMANDE MINE AND RETURN.		
12.4	FROM NQUTHU THROUGH ESHO STANGER AND T STATION AND P SMITH STREET,	DWE, PROCEED ALONG R66,RIGHT INTO R102 TO N TO N2,RIGHT INTO R1020/N2 AND PROCEED DIREC ROCEED ALONG UMNGENI ROAD INTO SOLDIERS N RIGHT INTO WARWICK AVENUE, INTO UNIVERSITY	IGINGINDLOVU AI T TO DURBAN IN WAY, RIGHT INTO AVENUE TAXI RA	PASSING THROUGH MELMOTH, RIGHT INTO R66 PASSING ND PROCEED TO STANGER ALONG R102, PASSING THROUGH O R102 INTO UMNGENI ROAD (R102) SETTING DOWN AT DURBAN LEOPOLD STREET, LEFT INTO MARKET STREET, RIGHT INTO NK AND RETURN ALONG WARWICK AVENUE, RIGHT INTO ALICE NQUTHU ALONG THE FORWARD ROUTE IN REVERSE.		
12.5	FROM NQUTHU	TO ALLEN STREET AT THE LAST ROBOT TURN LEFT	4 TO BLOOD RIVE T AND RIGHT TO I	R,INTO R34(P41),INTO R37,LEFT INTO N11 AND PROCEED TO NEWCASTLE TAXI RANK RETURN TO NQUTHU ALONG THE		
12.6	FROM NQUTHU ROUTE AND RE	TURN ALONG THE FORWARD ROUTE IN REVERSE.	T MASONDO CRO	SSING WHICH BECOMES R9 PICKING UP AND DROPPING OFF EN		
12.7	FROM NQUTHU BECOMES R14 A VRYHEID.AT TH	AND PROCEED TO JUNCTION OF VRYHEID AND ME E FIRST ROBOT, TURN RIGHT AND SHORT LEFT VR	LMOTH ROADS W	BECOMES R9, PROCEED ALONG MONDLO/GOBINSIMBI WHICH HICH BECOMES R43 AND PROCEED TO UTRECHT STREET IN & AND RETURN ALONG THE FORWARD ROUTE IN REVERSE.		
12.8	FROM NQUTHU		INTO AND ALONG	P50-3 STRAIGHT TO NKANDLA TAXI RANK AND RETURN ALONG		
12.9	THE FORWARD ROUTE IN REVERSE. 2207GY1205GJ10047654 - NQUTU TO JOHANNESBURG FROM NOUTHU TAXI RANK R66 PROCEED TO MNYANDU CROSSING TURN LEFT TO R33/R68 BYPASS DUNDEE ALONG VICTORIA STREET, INTO KAREL LANDMAN, JOINING R68, RIGHT INTO AND LONG N11, BY PASS NEWCASTLE AND PROCEEDING THROUGH VOLKRUST ALONG JOUBERT STREET INTO DAN PIENAAR STREET (R543) INTO AND LONG R23 TO STANDERTON, PASSING THROUGH STANDERTON, ALONG BOTHA STREET, LOMBARD STREET KROG STREET INTO R23 BY PASSING GREYLINGSTAD AND BALFOUR TOWARDS HEIDELBERG, TURN RIGHT INTO N3, PROCEED DIRECT INTO VOSLOORUS TAXI RANK AND PROCEED INTO AND ALONG N17 TO GERMISTON TAXI RANK, OFF LOADING ONLY AND PROCEED DIRECT TO M2 INTO AND ALONG N12, PEASE ROAD INTO BARA CITY TAXI RANK AND RETURN INTO NQUTHU ALONG THE FORWARD ROUTE IN REVERSE.					
12.10		0047655 - NQUTU TO JOHANNESBURG CBD AXI RANK INTO R34 TO BLOODRIVER, BYPASSING I	UTRECHT, RIGHT	INTO N11 AND PROCEED AS IN ROUTE (JOHANNESBURG)		
12.11	2207GY2207GY0 FROM NQUTHU	0047657 - NQUTU TO EMPANGENI TAXI RANK ALONG THE SAME ROUTE AS IN 3ABOV	/E,UP TO NKWALI	NI ALONG R66 AT KWALINI TURN LEFT INTO AND ALONG NK AND RETURN THE FORWARD ROUTE IN REVERSE.		
12.12	,	0047658 - NQUTHU TO DUNDEE				
	RETURN TO NO	UTHU ALONG THE FORWARD ROUTE IN REVERSE.	NTO VICTORIA ST	REET, RIGHT INTO SMITH STREET INTO DUNDEE TAXI RANK AND		
12.13	FROM NQUTHU	2207GY2207J510047659 - NQUTU TO NONDWENI FROM NQUTHU TAXI RANK TO NONDWENI TAXI RANK ALONG MAIN ROAD (P36-2 AND RETURN ALONG THE FORWARD ROUTE IN REVERSE.(PICKING UP AND SETTING DOWN PASSENGERS EN ROUTE.				

A start		transport	GAZETTE
Sh		Department: Transport	LGKZNG49-2023-MAR
	Statistical ANNU	Province of KwaZulu-Natal	REGION: ALL
2.14	FROM NONDWE R34 AND PROCI		CEED TO MONDLO - VRYHEID ROAD CROSSING WHICH IS R17, TURN LEFT INTO CH STREET AND TURN LEFT INTO VRYHEID TAXI RANK AND RETURN ALONG
2.15	2207GY2206YH1	0047661 - NQUTHU TO ULUNDI	
	<b>T-JUNCTION FR</b>		168 TO BABANANGO ALONG R68, TURN LEFT TO GRAVEL ROAD P432 DOWN TO A , LEFT INTO AND ALONG R66 INTO ULUNDI TAXI RANK AND RETURN WITH SOME
2.16	2207GY2202DH	10047662 - NQUTHU TO LADYSMITH	
	KAREL LANDMA	N STREET, JOINING R68 AND PROCEED ALONG R68, B	333 TO DUNDEE, PASSING THROUGH DUNDEE ALONG VICTORIA STREET, INTO YPASSING GLENCOE, LEFT INTO ALONG N11-2 TO LADYSMITH. AT THE FIRST DAD TAXI RANK AND RETURN ALONG THE FORWARDS ROUTE IN REVERSE
2.17	2207GY22068T1	0047663 - NQUTHU TO PIETERMARITZBURG	
	BECOMES R33/I BYPASSING CO OFF-RAMP, RIG	R68 VIA GLENCOE R1YSMITH TURN LEFT AT THE FIRST LENSO INTO N3 AND PROCEED DIRECT TO PIETERMA	TH. UPON ENTERING LAD TO PIETERMARITZBURG VIA DUNDEE VIA WHICH TRAFFIC LIGHT INTO AND ALONG R44 INTO P325 BECOMING P544,INTO R103 RITZBURG. ENTERING PIETERMARITZBURG LEFT INTO THE CHURCH STREET APPROVED TAXI RANK OFF CHURCH STREET AND RETURN ALONG THE
2.18	FROM NQUTHU	00047664 - NQUTU TO QHUDENI TAXI RANK INTO AND ALONG R68 AND AND TURN RIG WARD ROUTE IN REVERSE.	HT INTO P16/3 TO P32 KWABALOYI QHUDENI AND RETURN TO NQUTHU WITH
2.19		00047665 - SIBONGILE TO NQUTU LE ALONG L1993 INTO R68 AND PROCEED INTO NQUTH	IU TAXI RANK AND RETURN.
2.20		00047666 - MABULULWANE TO NQUTU LWANE SUB TAXI RANK INTO AND ALONG D1297 INTO F	R68 AND PROCEED TO NQUTHU TAXI RANK AND RETURN.
2.21	FROM KWAMBA	00047672 - ZICOLE TO NQUTU THA TRADING STORE INTO AND ALONG D1347,RIGHT I TE IN REVERSE.	NTO P54 AND PROCEED TO NQUTHU TAXI RANK AND RETURN ALONG THE
2.22			8 AND PROCEED TO NQUTHU TAXI RANK AND RETURN ALONG THE FORWARD
2.23		00047674 - SILUTSHANA TO NQUTU ANA SUB RANK INTO AND ALONG R68 TO NQUTHU TAX	I RANK AND RETURN ALONG THE FORWARD ROUTE IN RESERVE
2.24		00047675 - HLATHI DAM TO NQUTU NAM SUB RANK INTO AND ALONG R68 TO NQUTHU TAX	I RANK AND RETURN ALONG THE FORWARD ROUTE IN RESERVE.
2.25	FROM ISANDLW	)0047676 - ISANDLWANA TO NQUTHU /ANA SUB RANK INTO AND ALONG P58,TURN LEFT INT( TE IN REVERSE.	D R68 AND PROCEED TO NQUTHU TAXI RANK AND RETURN ALONG THE
2.26			58 AND PROCEED TO NQUTHU TAXI RANK AND RETURN ALONG THE FORWARD
2.27		0050375 - MABULULWANE TO NQUTU LWANE SUB TAXI RANK INTO AND ALONG D1297 INTO F	R68 AND PROCEED TO NQUTHU TAXI RANK AND RETURN.
12.28		00050409 - HLAZAKAZI TO NQUTHO IZI SUB TAXI RANK INTO AND ALONG D1362, INTO R68 /	AND PROCEED TO NQUTHU TAXI RANK AND RETURN.
2.29		00050410 - MBOKODWENI TO NQUTU WE TO NQUTHU INTO AND ALONG L1992, INTO R68 PR	OCEED TO NQUTHU TAXI RANK AND RETURN.
2.30		00050411 - GRACE SUB TO NQUTU IUB RANK INTO AND ALONG P53 TO NQUTHU TAXI RAN	K AND RETURN.
2.31	FROM GRACE S	00050414 - GRACE SUB TO MONDLO UB RANK TO MONDLO ALONG P411 AND RETURN.	
2.32	FROM GRACE S	)0050415 - GRACE SUB TO DUNDEE IUB RANK TO DUNDEE, INTO AND ALONG P54, LEFT INT THE DUNDEE TAXI RANK AND RETURN.	TO AND ALONG P34-2, INTO P33 INTO VICTORIA STREET, RIGHT INTO SMITH
2.33			NTO AND ALONG P34-2, INTO KERK –CHURCH STREET, TO THE VRYHEID TAXI
2.34	FROM GRACE S	00050417 - GRACE SUB TO KINGSLEY SUB RANK TO KINGSLEY, INTO AND ALONG P54 TO BLO SI RANK AND RETURN.	ODRIVER, LEFT INTO P34-2, INTO P33, LEFT INTO KINGSLEY, INTO AN
2.35		00050418 - GRACE SUB TO UTRECHT SUB TAXI RANK, INTO AND ALONG P54, INTO R34 (P41),	AND PROCEED TO UTRECHT, LEFT INTO UTRECHT TAXI RANK AND RETURN.

	transport		GAZETTE
2	Department:		LGKZNG49-2023-MAR
	Transport		REGION: ALL
	Province of KwaZulu-Natal		REGION. ALL
1)	Application Number: APP0151571	2)	Gazette Number: LGKZNG49-2023-MAR
3)	Applicant: MJ RADEBE ID NO. 5810275827084	4)	Applicant Address: E1323 UMPHAFA STREET
	Association: KLIPRIVER TAXI ASSOCIATION		EZAKHENI 3381
5)	Existing Licence Holder: NOT APPLICABLE ID NO. NOT APPLICABLE	6)	Existing Licence Holder Address: NOT APPLICABLE
7)	Type of application: NEW OPERATING LICENCE	8)	Operating Licence Number: NOTAVAILABLE
9)	Vehicle Type: MINIBUS	10)	1 X 15 (SEATED) + 0 (STANDING)
11)	Region: UTHUKELA		
12.1	2100BF21001910051115 - LADYSMITH TO BERGVILLE INBOUND: FROM LYELL STREET TAXI RANK, TURN LEFT INTO LYELL STREET, PROCEED ALONG R616, TURN LEFT INTO R74, TURN LEFT INTO KI STREET, ALONG WEST STREET, TURN LEFT INTO APPROVED TAXI INTO HIGH STREET, TURN RIGHT INTO SHAWATT STREET, TURN R R74, TURN RIGHT INTO R616, PROCEED ALONG R616, TURN LEFT I STREET TAXI RANK	NGSWAY STREET I RANK IN BERGVI RIGHT INTO SOUTI	, TURN RIGHT INTO SOUTH STREET, TURN LEFT INTO WEST LLE OUTBOUND: FROM APPROVED TAXI RANK IN BERGVILLE, 1 STREET, TURN LEFT INTO KINGSWAY STREET, TURN RIGHT INTO
12.2	2100BF2100F510051118 - LADYSMITH TO NEWCASTLE.		
	FROM LYELL STREET TAXI RANK TURN LEFT INTO QUEEN STREET ROAD TURN INTO NEWCASTLE ROAD INTO N11 AND PROCEED ALC KIRKLAND STREET TURN RIGHT INTO NEWCASTLE RANK INTO TE	ONG NEWCASTLE	
	OUTBOUND.		
	FROM NEWCASTLE TAXI RANK IN TERMINUS STREET AND TURN LI NEWCASTLE ROAD N11. PROCEED ALONG NEWCASTLE ROAD N11 AND DROP AND TURN RIGHT INTO ALFRED STREET AND TURN LEF	I TURN RIGHT INT	O THOMPSON ROAD ALONG THOMPSON ROAD INTO ILLING ROAD
12.3	2100BF2202C710051117 - LADYSMITH TO GREYTOWN.		
	FROM LYELL STREET TAXI RANK TURN LEFT INTO QUEEN STREET INTO R103 AND TURN LEFT INTO R74 INTO MUDEN ROAD AND TUR		
	OUTBOUND.		
	FROM UMHLANGENI TAXI RANK TURN RIGHT INTO BELL STREET, 1 INTO R74 TURN RIGHT INTO R103 PROCEED ALONG R103 AND TUF RANK.		
12.4	2100BF2202DH00051113 - LADYSMITH TO HARRISMITH.		
	INBOUND.		
	LADYSMITH/EMNAMBITHI TO HARRISMITH FROM LYELL STREET TAXI RANK, TURN LEFT INTO QUEEN STREET LYELL STREET TAXI RANK, TURN LEFT INTO QUEEN STREET, TURI INTO PORT ROAD, INTO HARRISMITH ROAD R103, PROCEED ALON RANK IN MARCLEECHNIA STREET.	N LEFT INTO LYEL	L STREET, TURN RIGHT INTO KING STREET, ALONG KING STREET,
	OUTBOUND.		
	FROM HARRISMITH TAXI RANK IN MARCHECHNIA STREET CORNER HARRISMITH ROAD R103, INTO PORT ROAD, INTO KING STREET, A	R, GARVODE STRI LONG KING STRE	EET, INTO HARRISMITH STREET ROAD R103, PROCEED ALONG ET, TURN RIGHT INTO LYELL STREET RANK.
12.5	2100BF2202EV10051116 - LADYSMITH/EMNAMBITHI TO WINTERTON FROM LYELL STREET TAXI RANK TURN LEFT INTO QUEEN STREET TURN RIGHT INTO R616 PROCEED ALONG R616 TURN LEFT INTO V INTO WINTERTON TAXI RANK.	, TURN LEFT INTO	D LYELL STREET, TURN LEFT INTO N11 AND PROCEED ALONG N11, 0 R616 PROCEED AND TURN LEFT INTO R74 AND TURN RIGHT
	OUTBOUND: FROM WINTERTON TAXI RANK TURN LEFT INTO R74, TURN RIGHT TURN LEFT INTO N11 AND PROCEED ALONG N11 AND TURN INTO I		
12.6	2100BF2207BP10051119 - LADYSMITH TO DUNDEE.		
	INBOUND.		
	FROM LYELL STREET TAXI RANK TURN LEFT INTO QUEEN STREET ROAD N11 PROCEED ALONG NEWCASTLE ROAD N11 AND TURN RI AND TURN RIGHT INTO R68 KARILANDMAN STREET, TURN LEFT IN SMITH STREET AND TURN LEFT INTO DUNDEE TAXI RANK.	IGHT INTO R602 R	OAD ELANDSLAAGTE ALONG R602 ROAD TURN RIGHT INTO R614
	OUTBOUND.		
	FROM DUNDEE TAXI RANK TURN RIGHT INTO SMITH STREET, TUR R68 TURN RIGHT INTO KARILANDMAN STREET R68 TURN LEFT INT NEWCASTLE ROAD N11 AND PROCEED ALONG NEWCASTLE ROAD ILLING ROAD AND DROP OFF AND TURN RIGHT INTO ALFRED STRE INTO LYELL TAXI RANK.	O R614 AND PRO N11 TURN LEFT	CEED ALONG R614 TURN LEFT INTO R602. TURN LEFT INTO INTO THOMPSON ROAD. FROM THOMPSON ROAD TURN INTO

		transport Department:	GAZETTE LGKZNG49-2023-MAR
4		Transport Province of KwaZulu-Natal	REGION: ALL
12.7	INBOUND FROM INTO HARRISMI ALONG MAMLOO APPROVED TAX ROAD, PROCEE	"H R103, ALONG HARRISMITH R103 ROAD DT STREET INTO PHUTHADITSHABA CORI I RANK IN PHUTHADITSHABA, CORNER M. D ALONG R527 ROAD, INTO MARCKECHNI	NTO QUEEN STREET, TURN LEFT INTO DEATE STREET, INTO HARRISMITH ROAD, TURN LEFT INTO R527 PROCEED R527, TURN LEFT INTO MOMLOOT STREET QWAQWA, PROCEED IER MAMDOI STREET AND MOTEBANG STREET TAXI RANK IN QWAQWA OUTBOUND FROM AMDOI STREET AND MOTEGANG STREET, INTO MAMPOI STREET, TURN RIGHT INTO R527 A STREET, INTO HARRISMITH ROAD R103, PROCEED ALONG HARRISMITH R103, INTO PORT ET, TURN RIGHT INTO LYELL STREET TAXI RANK
12.8	INBOUND: FROM LYELL ST R103 TURN LEFT ALONG CROMPT AND PROCEED / OUTBOUND: FROM OSBORNE	TINTO N3 AND PROCEED ALONG AND TU ON ROAD BACK INTO N3 PROCEED ALON AND TURN LEFT INTO OSBORNE STREET E STREET TAXI RANK TURN LEFT INTO FIF	I STREET, TURN INTO LYELL STREET, TURN INTO N11 AND INTO R103 AND PROCEED ALONG RN LEFT INTO PINETOWN OLD MAIN ROAD, TURN INTO CROMPTON ROAD AND DROP OFF IG N3 INTO OLD DUTCH ROAD TURN INTO ALICE STREET TURN LEFT INTO UMNGENI ROAD TAXI RANK. IST AVENUE AND JOIN EPSOME ROAD INTO UMNGENI ROAD AND TURN RIGHT INTO D TURN RIGHT INTO N11 TURN INTO LYELL STREET TAXI RANK.
12.9	FROM LYELL ST INTO R103, PRO TURN LEFT INTO RIGHT INTO CHU OUTBOUND: FROM PINE STR LEFT INTO BOSH	CEED ALONG R103, TURN LEFT INTO N3, DOOM STREET, LEFT INTO RETIEF STRE JRCH STREET, TURN RIGHT INTO OTTO L EET TAXI RANK, TURN LEFT INTO CHURC IOFF STREET, INTO THE CIRCLE, PROCEI	URG N STREET, TURN LEFT INTO LYELL STREET, ALONG LYELL STREET, TURN LEFT INTO N11, PROCEED ALONG N3, TURN RIGHT INTO CHURCH STREET, TURN RIGHT INTO EAST STREET, ET, TURN RIGHT INTO PIETERMARITZ STREET, TURN LEFT INTO BOSHOFF STREET, TURN ANE, TURN LEFT INTO PIETERMARITZ STREET, TURN LEFT INTO PINE STREET TAXI RANK H STREET, TURN LEFT INTO WEST STREET, TURN RIGHT INTO VICTORIA STREET, TURN ED ALONG, TURN LEFT INTO N3 FREEWAY, PROCEED ALONG N3 FREEWAY, TURN LEFT INTO YELL STREET, ALONG LYELL STREET, TURN RIGHT INTO LYELL STREET TAXI RANK
12.10	INBOUND. FROM LYELL ST ALONG N11, INT LEFT INTO RETII OUTBOUND. FROM WEENEN	O R103, PROCEED ALONG R103, TURN LE RF STREET, TURN LEFT INTO VALLEY STF TAXI RANK IN VALLEY STREET, TURN LEF EED AND TURN RIGHT INTO R103, PROCE	N STREET, TURN LEFT INTO LYELL STREET, ALONG LYELL STREET, TURN LEFT INTO N11, FT INTO R74, PROCEED ALONG R74, TURN LEFT INTO ANDRIES PRETORIUS STREET, TURN REET TAXI RANK IN WEENEN. T INTO BOSHOFF STREET, TURN LEFT INTO ANDRIES PRETORIOUS STREET, TURN RIGHT RED INTO R103, TURN LEFT INTO N11, INTO LYELL STREET, TURN EIGHT INTO LYELL STREET
12.11	2202DH2202EN1 INBOUND. FROM LYELL ST HARDING STREE OUTBOUND. FROM ESTCOUF	20051257 - LADYSMITH TO ESTCOURT. REET TAXI RANK, TURN LEFT INTO QUEE ET, TURN LEFT INTO ESTCOURT TAXI RAN	N STREET, TURN LEFT INTO LYELL STREET, TURN LEFT INTO R103, PROCEED R103 INTO IK. RA STREET, TURN LEFT INTO HARDING STREET, INTO R103, PROCEED ALONG R103, TURN ET, AND TURN RIGHT INTO LYELL STREET.

		<b>transport</b> Department: Transport Province of KwaZulu-Natal		GAZETTE LGKZNG49-2023-MAR REGION: ALL
1)	Application Nun	nber: APP0151572	2)	Gazette Number: LGKZNG49-2023-MAR
3)	Applicant: T MH ID NO. 02100157 Association: MA		4)	Applicant Address: P O BOX 1057 GREYTOWN 3250
5)	Existing Licence ID NO. NOT APP	e Holder: NOT APPLICABLE PLICABLE	6)	Existing Licence Holder Address: NOT APPLICABLE
7)	Type of applicat	ion: NEW OPERATING LICENCE	8)	Operating Licence Number: NOTAVAILABLE
9)	Vehicle Type: M	INIBUS	10)	1 X 15 (SEATED) + 0 (STANDING)
11)	Region: UMGUN	IGUNDLOVU		
12.2	PIETERMARITZE LOAD PASSENG		RITZ STREET TO	HROUGH GREYTOWN AND JOIN R33, PASS NEW HANOVER TO ) CHURCH STREET TO RANK (KWAMDAPHUNA), OFFLOAD AND REYTOWN).
		I TAXI RANK VIA R74, PASS HOWICK TO N3 TO PIETEI CHURCH STREET TO KWAMDAPHUNA RANK WHERE		BY CHURCH STREET AND TURN LEFT TO PIETERMARITZ STREET ND LOAD PASSENGERS BACK TO RIETVLEI.
12.3	2202C72202C70	0054924 - ESHANE TO GREYTOWN		
	FROM SHANE VIA D1627 AND R74, PASS WELGEGUND GARAGE TO GREYTOWN TURN LEFT TO SURGENT STREET OFFLOAD AND LOAD PASSENGERS			
1		A D1627 AND R74, PASS WELGEGUND GARAGE TO G E VIA SAME ROUTE.	REYTOWN TUP	IN LEFT TO SURGENT STREET OFFLOAD AND LOAD PASSENGERS
12.4	BACK TO SHANE		REYTOWN TUP	IN LEFT TO SURGENT STREET OFFLOAD AND LOAD PASSENGERS
12.4	BACK TO SHANE 2202C72202C700 FROM NTEMBIS	EVIA SAME ROUTÉ. 2054929 - ENTEMBENI TO GREYTOWN	TO GREYTOW	N TURN LEFT TO MATLAND STREET RIGHT INTO SURGENT
12.4	BACK TO SHANE 2202C72202C700 FROM NTEMBIS STREET TO THE	E VIA SAME ROUTÉ. 2054929 - ENTEMBENI TO GREYTOWN WENI VIA D1327 TO R74 PASS WELGEGUND GARAGE	TO GREYTOW	N TURN LEFT TO MATLAND STREET RIGHT INTO SURGENT
	BACK TO SHANE 2202C72202C700 FROM NTEMBIS STREET TO THE 2202C72202C700 FROM MBALANE	E VIA SAME ROUTÉ. 2054929 - ENTEMBENI TO GREYTOWN WENI VIA D1327 TO R74 PASS WELGEGUND GARAGE RANK OFF LOAD AND LOAD BACK TO MATIMATOLO 2054930 - MBALANE TO GREYTOWN	ETO GREYTOW	N TURN LEFT TO MATLAND STREET RIGHT INTO SURGENT
	BACK TO SHANE 2202C72202C700 FROM NTEMBIS STREET TO THE 2202C72202C700 FROM MBALANE SURGE3NT STR	E VIA SAME ROUTÉ. 2054929 - ENTEMBENI TO GREYTOWN WENI VIA D1327 TO R74 PASS WELGEGUND GARAGE RANK OFF LOAD AND LOAD BACK TO MATIMATOLO 2054930 - MBALANE TO GREYTOWN E VIA D21 PASS GREYTOWN TURN TO R622 TO GREY	ETO GREYTOW	N TURN LEFT TO MATLAND STREET RIGHT INTO SURGENT TE.
12.5	BACK TO SHANE 2202C72202C700 FROM NTEMBIS STREET TO THE 2202C72202C700 FROM MBALANE SURGE3NT STF 2202C72207KA0 FROM MATIMAT	E VIA SAME ROUTÉ. 2054929 - ENTEMBENI TO GREYTOWN WENI VIA D1327 TO R74 PASS WELGEGUND GARAGE RANK OFF LOAD AND LOAD BACK TO MATIMATOLO 2054930 - MBALANE TO GREYTOWN E VIA D21 PASS GREYTOWN TURN TO R622 TO GREY REET LOAD BACK TO MBALANE VIA SAME ROUTE. 2054926 - MATIMATOLO TO DURBAN OLO VIA D1627, TURN LEFT TO R74, PASS WELGEGU	TO GREYTOW VIA SAME ROU TOWN TURN RI ND GARAGE TH	N TURN LEFT TO MATLAND STREET RIGHT INTO SURGENT TE.
12.5	BACK TO SHANE 2202C72202C700 FROM NTEMBIS STREET TO THE 2202C72202C700 FROM MBALANE SURGE3NT STF 2202C72207KA0 FROM MATIMAT PIETERMARITZE ROUTE.	E VIA SAME ROUTÉ. 2054929 - ENTEMBENI TO GREYTOWN WENI VIA D1327 TO R74 PASS WELGEGUND GARAGE RANK OFF LOAD AND LOAD BACK TO MATIMATOLO 2054930 - MBALANE TO GREYTOWN E VIA D21 PASS GREYTOWN TURN TO R622 TO GREY REET LOAD BACK TO MBALANE VIA SAME ROUTE. 2054926 - MATIMATOLO TO DURBAN OLO VIA D1627, TURN LEFT TO R74, PASS WELGEGU	TO GREYTOW VIA SAME ROU TOWN TURN RI ND GARAGE TH	N TURN LEFT TO MATLAND STREET RIGHT INTO SURGENT TE. GHT TO DURBAN STREET RIGHT INTO BELL STREET LEFT INTO IROUGH GREYTOWN, JOIN R33, PASS NEW HANOVER, PASS

		transport			GAZETTE
2		Department:			
		Transport <b>Province of KwaZulu-Natal</b>			BEGION: ALL
	ARKING ARM				
1) 3)	Application Nu Applicant: SS 0	mber: APP0151574	2) 4)		Gazette Number: LGKZNG49-2023-MAR Applicant Address:
3)	ID NO. 5301175		4)		PRIVATE BAG X1004 LADYSMITH
					3370
5)	ID NO. NOT API	<b>æ Holder:</b> NOT APPLICABLE PLICABLE	6)		Existing Licence Holder Address: NOT APPLICABLE
7)	Type of applica	tion: NEW OPERATING LICENCE	8)		Operating Licence Number: NOTAVAILABLE
9)	Vehicle Type: N		10)		1 X 15 (SEATED) + 0 (STANDING)
11)	Region: UTHUK				
12.1	FROM LYELL S PROCEED ALO STREET, ALON INTO HIGH STR	NG R616, TURN LEFT INTO R74, TURN LEFT G WEST STREET, TURN LEFT INTO APPRO IEET, TURN RIGHT INTO SHAWATT STREET HT INTO R616, PROCEED ALONG R616, TUR	. STREET, ALONG LYELI F INTO KINGSWAY STRE VED TAXI RANK IN BER F, TURN RIGHT INTO SC	ET, 1 GVILL UTH :	REET, TURN LEFT INTO N11, ALONG N11, TURN RIGHT INTO R616, TURN RIGHT INTO SOUTH STREET, TURN LEFT INTO WEST LE OUTBOUND: FROM APPROVED TAXI RANK IN BERGVILLE, STREET, TURN LEFT INTO KINGSWAY STREET, TURN RIGHT INTO EFT INTO N11, INTO LYELL STREET, TURN RIGHT INTO LYELL
12.2		0051118 - LADYSMITH TO NEWCASTLE.			
	INBOUND.			VE'''	STREET, TURN LEFT INTO CRAWSHAW ROAD, CRAWSHAW
	ROAD TURN IN		CEED ALONG NEWCAS	TLE F	. STREET, TURN LEFT INTO CHAWSHAW ROAD, CHAWSHAW ROAD N11 AND TURN LEFT INTO ATTEN STREET AND TURN INTO
	OUTBOUND.				
	NEWCASTLE R		ROAD N11 TURN RIGHT	INTO	D STREET, TURN RIGHT INTO ATTEN STREET, TURN RIGHT INTO THOMPSON ROAD ALONG THOMPSON ROAD INTO ILLING ROAD W ROAD INTO LYELL STREET TAXI RANK.
12.3	2100BF2202C71	0051117 - LADYSMITH TO GREYTOWN.			
	INBOUND.				
					. STREET, TURN LEFT INTO N11 AND PROCEED ALONG N11 AND L STREET, TURN INTO UMHLANGEINI TAXI RANK IN GREYTOWN.
	OUTBOUND.				
					JDEN ROAD AND PROCEED ALONG MUDEN ROAD AND TURN IND PROCEED ALONG N11, TURN INTO LYELL STREET TAXI
12.4	2100BF2202DH0	00051113 - LADYSMITH TO HARRISMITH.			
	INBOUND.				
	FROM LYELL ST LYELL STREET INTO PORT RO	TAXI BANK TUBN LEFT INTO OUEEN STRE	ET TUBN LEFT INTO L	VEL I	KEATES STREET, TURN RIGHT INTO PORT ROAD, OR FROM STREET, TURN RIGHT INTO KING STREET, ALONG KING STREET, AD R103 INTO HARRISMITH ROAD R103, INTO HARRISMITH TAXI
	OUTBOUND.				
					ET, INTO HARRISMITH STREET ROAD R103, PROCEED ALONG T, TURN RIGHT INTO LYELL STREET RANK.
12.5	FROM LYELL S	TO R616 PROCEED ALONG R616 TURN LEF	N STREET, TURN LEFT I		LYELL STREET, TURN LEFT INTO N11 AND PROCEED ALONG N11, R616 PROCEED AND TURN LEFT INTO R74 AND TURN RIGHT
		TON TAXI RANK TURN LEFT INTO R74, TUR O N11 AND PROCEED ALONG N11 AND TUI			ED ALONG R600 TURN RIGHT INTO R616 TURN LEFT INTO R103 IL THE TAXI RANK.
12.6	2100BF2207BP1	10051119 - LADYSMITH TO DUNDEE.			
	INBOUND.				
	ROAD N11 PRO AND TURN RIGI	CEED ALONG NEWCASTLE ROAD N11 AND	N TURN RIGHT INTO R60	2 RO	. STREET, TURN INTO CRAWSHAW ROAD INTO NEWCASTLE AD ELANDSLAAGTE ALONG R602 ROAD TURN RIGHT INTO R614 ET, TURN LEFT INTO SMITH STREET AND PROCEED ALONG
	OUTBOUND.				
	R68 TURN RIGH	IT INTO KARILANDMAN STREET R68 TURN OAD N11 AND PROCEED ALONG NEWCAST ND DROP OFF AND TURN RIGHT INTO ALFI	LEFT INTO R614 AND P LE ROAD N11 TURN LE	roce Ft in	EET, AND RIGHT INTO VICTORIA STREET R68. VICTORIA STREET EED ALONG R614 TURN LEFT INTO R602. TURN LEFT INTO ITO THOMPSON ROAD. FROM THOMPSON ROAD TURN INTO NG ALFRED STREET AND TURN LEFT INTO CRAWSHAW ROAD

		transport	GAZETTE
Sh			LGKZNG49-2023-MAR
		Transport Province of KwaZulu-Natal	REGION: ALL
	ANNO AND	Province of Kwazulu-Natal	
12.7	INBOUND FROM: INTO HARRISMIT ALONG MAMLOC APPROVED TAXI ROAD, PROCEEL	H R103, ALONG HARRISMITH R103 ROAL T STREET INTO PHUTHADITSHABA COP RANK IN PHUTHADITSHABA, CORNER M ) ALONG R527 ROAD, INTO MARCKECHN	INTO QUEEN STREET, TURN LEFT INTO DEATE STREET, INTO HARRISMITH ROAD, TURN LEFT D, INTO R527 PROCEED R527, TURN LEFT INTO MOMLOOT STREET QWAQWA, PROCEED NER MAMDOI STREET AND MOTEBANG STREET TAXI RANK IN QWAQWA OUTBOUND FROM 1AMDOI STREET AND MOTEGANG STREET, INTO MAMPOI STREET, TURN RIGHT INTO R527 IIA STREET, INTO HARRISMITH ROAD R103, PROCEED ALONG HARRISMITH R103, INTO PORT EET, TURN RIGHT INTO LYELL STREET TAXI RANK
12.8		051120 - LADYSMITH TO DURBAN	
	R103 TURN LEFT ALONG CROMPT AND PROCEED A OUTBOUND:	INTO N3 AND PROCEED ALONG AND TU ON ROAD BACK INTO N3 PROCEED ALO IND TURN LEFT INTO OSBORNE STREET	
			IRST AVENUE AND JOIN EPSOME ROAD INTO UMNGENI ROAD AND TURN RIGHT INTO ND TURN RIGHT INTO N11 TURN INTO LYELL STREET TAXI RANK.
12.9	FROM LYELL STE INTO R103, PROC TURN LEFT INTO	CEED ALONG R103, TURN LEFT INTO N3 BOOM STREET, LEFT INTO RETIEF STR	BURG EN STREET, TURN LEFT INTO LYELL STREET, ALONG LYELL STREET, TURN LEFT INTO N11, PROCEED ALONG N3, TURN RIGHT INTO CHURCH STREET, TURN RIGHT INTO EAST STREET, EET, TURN RIGHT INTO PIETERMARITZ STREET, TURN LEFT INTO BOSHOFF STREET, TURN LANE, TURN LEFT INTO PIETERMARITZ STREET, TURN LEFT INTO PINE STREET TAXI RANK
	LEFT INTO BOSH	OFF STREET, INTO THE CIRCLE, PROCE	CH STREET, TURN LEFT INTO WEST STREET, TURN RIGHT INTO VICTORIA STREET, TURN ED ALONG, TURN LEFT INTO N3 FREEWAY, PROCEED ALONG N3 FREEWAY, TURN LEFT INTO LYELL STREET, ALONG LYELL STREET, TURN RIGHT INTO LYELL STREET TAXI RANK
12.10	2202DH2202DH0	0051110 - LADYSMITH TO WEENEN.	
	INBOUND.		
	ALONG N11, INTO		EN STREET, TURN LEFT INTO LYELL STREET, ALONG LYELL STREET, TURN LEFT INTO N11, EFT INTO R74, PROCEED ALONG R74, TURN LEFT INTO ANDRIES PRETORIUS STREET, TURN REET TAXI RANK IN WEENEN.
	OUTBOUND.		
		EED AND TURN RIGHT INTO R103, PROC	FT INTO BOSHOFF STREET, TURN LEFT INTO ANDRIES PRETORIOUS STREET, TURN RIGHT EED INTO R103, TURN LEFT INTO N11, INTO LYELL STREET, TURN EIGHT INTO LYELL STREET
12.11	2202DH2202EN10	051257 - LADYSMITH TO ESTCOURT.	
	INBOUND.		
		REET TAXI RANK, TURN LEFT INTO QUEI T, TURN LEFT INTO ESTCOURT TAXI RA	EN STREET, TURN LEFT INTO LYELL STREET, TURN LEFT INTO R103, PROCEED R103 INTO NK.
	OUTBOUND.		
			DRA STREET, TURN LEFT INTO HARDING STREET, INTO R103, PROCEED ALONG R103, TURN EET, AND TURN RIGHT INTO LYELL STREET.

		<b>transport</b> Department: Transport Province of KwaZulu-Natal		GAZETTE LGKZNG49-2023-MAR REGION: ALL
1)	Application Nun	nber: APP0151578	2)	Gazette Number: LGKZNG49-2023-MAR
3)	Applicant: SW N ID NO. 79110354 Association: KL		4)	Applicant Address: P.O BOX 50 LADYSMITH 3370
5)	Existing Licence ID NO. NOT APP	Holder: NOT APPLICABLE PLICABLE	6)	Existing Licence Holder Address: NOT APPLICABLE
7)	Type of applicat	ion: NEW OPERATING LICENCE	8)	Operating Licence Number: NOTAVAILABLE
9)	Vehicle Type: M	INIBUS	10)	1 X 15 (SEATED) + 0 (STANDING)
11)	Region: UTHUK	ELA		
12.1	A INBOUND: FRO INTO HELPMEKA ROAD, TURN LEF LEFT INTO CRA	VAR ROAD LOAD AND OFFLOAD INTO DANSKRAA FT INTO THOMPSON ROAD INTO ILLING ROAD LC WSHAW ROAD INTO LYEEL STREET,TURNRIGHT NI STREET OFFLOAD ALONG MURCHISON TURN	ONG SHAKA STREET AL LOAD AND OFFLO DAD AND OFFLOAD A INTO LYELL STREET	TE ONE 'TURN INTO P325 LOAD AND OFFLOAD,ALONG P325 TURN LEFT JAD,ALONG HELPMEKAAR ROAD TURN LEFT INTO NEWCASTLE ALONG ILLING ROAD TURN RIGHT INTO ALFRED STREET TURN T TAXI RANK.OR PROCEED ALONG ALFRED STREET,TURN LEFT REET TURN LEFT INTO LYELL STREET AND TURN RIGHT INTO
	CRASHSHAW R		LE ROAD ALONG NE	TURN RIGHT INTO LYELL STREET ALONG LYEEL STREET INTO WCASTLE ROAD TURN RIGHT INTO HELPMEKAAR ROAD ALONG INTO SHAKA STREET IN EZAKHENI TAXI RANK
	ROUTE TWO A. INBOUND : FF INDUSTRIAL AR		ELA ROAD ALONG S	TIMELA ROAD TURN LEFT INTO P333 TURN LEFT INTO EZAKHENI
	B. OUTBOUND:U	ISE THE SAME ROUTE AS PER FORWARD ROUTE	E.	

Light Characterized and a street of the		transport		GAZETTE
Province of KwaZulu-Natal     Province of KwaZulu-Natal ASSOCIATION     Province Difference Number: ACROPHIC TAXLASSOCIATION     Province Difference Number: NOT APPLICABLE     Province Difference Number: NOT APPLICABLE     Province Number: NOT APPLICABLE     Provin	2			
1) Applicant: BJ MASONDO     1) Applicant: BJ MASONDO     10 NO, SIG06515087     Association: KLEPRIVER TAXLASSOCIATION     Secondation: KLEPRIVER     Secondatio: KLEPRIVER     Secondatio: KLE				
Applicant BJ MASCHOO     Applicant Address:     Applicant Addre		Province of KwaZulu-Natal		REGION. ALL
10         No. 540106551067         9         GRINADEER STREET           Association: KLPRIVER TAXI ASSOCIATION         10079MITH         3070           9         Existing Licence Molder, NOT APPLICABLE         0)         Existing Licence Molder Address:           90         Not. NOT APPLICABLE         0)         Derating Licence Mumber: NOTAVAILABLE           91         Webic Type: MINIBUS         10)         1 X 14 (SEATED) + 0 (STANDING)           110         Region: UTHVKELA         10)         1 X 14 (SEATED) + 0 (STANDING)           121         2006F2000F010051114 - LAD/SMITH TO BERGYLLE INBOIND.         Endot Yolk (STANDING)           122         2006F200F010051114 - LAD/SMITH TO BERGYLLE INBOIND.         Endot Yolk (STANDING)           123         2006F200F50051119 - LAD/SMITH TO BERGYLLE INBOIND.         Endot Yolk (STANDING)           124         2006F200F50051119 - LAD/SMITH TO NEWCASTLE.         INBOLD           1252         2006F200F50051119 - LAD/SMITH TO NEWCASTLE.         INBOLD           124         2006F200F50051119 - LAD/SMITH TO NEWCASTLE.         INBOLD           1252         2006F200F50051119 - LAD/SMITH TO NEWCASTLE.         INBOLD           1262         2006F200F50051119 - LAD/SMITH TO NEWCASTLE.         INBOLD           1262         2006F200F50051119 - LAD/SMITH TO NEWCASTLE.         INBOLD	1)	Application Number: APP0151580	2)	Gazette Number: LGKZNG49-2023-MAR
5)         Existing Licence Holder: NOT APPLICABLE         6)         Existing Licence Holder: Address: NOT APPLICABLE           7)         Type of application: NEW OPERATING LICENCE         6)         Operating Licence Number: NOTAVAILABLE           9)         Vehicle Type: MINIBUS         10)         1 X 14 (SEATED) + 0 (STANDING)           11)         Region: UTHUKELA         6)         Operating Licence Number: NOTAVAILABLE           121         20006700000111         LADYSMITH TO BEROVILLE INDOUND: THEME TAXI MARK, UNIN LEPT INTO AVEL STITLET, TUNI LEPT INTO AVEL STITLET, TUNI LEPT INTO AVEL STITLET, TUNI NUM NEW INTO THE STITLET, ALONG WEST STITLET, TUNI MEAT INTO SAWATT STITLET, TUNI INTO LYELL STITLET, TUNI LEPT INTO AVEL STITLET, TUNI MIGHT INTO AVEL STI	3)	ID NO. 5401065515087	4)	9 GRINADEER STREET
ID NO. NOT APPLICABLE         IN NOT APPLICABLE           7         Type of application: NEW OPERATING LICENCE         B)         Operating Licence Number: NOTAVAILABLE           9)         Vehicle Type: MINBUS         10)         1 X 14 (SEATED) + 0 (STANDING)           17         Region: UTUKELA         10)         1 X 14 (SEATED) + 0 (STANDING)           18         DICORDITIONING THE COMMENT TO BENOVILLE INDOWN.         Environment of the Comment of the	_	Eviating License Holder, NOT ADDI ICADI E		
<ul> <li>9) VALUE TYPE: MINEUS</li> <li>10) 1 X 14 (SEATED) + 0 (STANDING)</li> <li>11) Region: UTHUKELA</li> <li>12) Biogen: UTHUKELA</li> <li>12) Biogen: UTHUKELA</li> <li>13) Region: UTHUKELA</li> <li>14) Biogen: UTHUKELA</li> <li>15) Region: UTHUKELA</li> <li>15) Region: UTHUKELA</li> <li>15) Region: UTHUKELA</li> <li>16) VALUE STREET, TURN LEFT INTO PAR, TURN LEFT INTO AND INTO AND MICHTUR DATE AND MICH TITO SOUTH STREET, TURN LEFT INTO PARA TURN REPORTED. TURN LEFT INTO AND SUM STREET, TURN REMT INTO AND AND AND AND AND AND AND AND AND AND</li></ul>	5)		6)	
<ul> <li>11) Region: UTHURELA</li> <li>121 ECOREPOSITION ALMONGTH TO ADMOSTLY ALMONGTHE TO BE RECTURE ALMONG LYELL STREET, TURN LEFT INTO AND AND AND AND AND AND AND AND AND AND</li></ul>	7)	Type of application: NEW OPERATING LICENCE	8)	Operating Licence Number: NOTAVAILABLE
<ul> <li>ansage/aronamosi http://docs.street.nu/science/street</li></ul>	9)	Vehicle Type: MINIBUS	10)	1 X 14 (SEATED) + 0 (STANDING)
<ul> <li>FPONLYELL STREET TAXE RANK, TURN LEFT INTO YELL STREET, TURN LEFT INTO WILL STREET, TURN REFT INTO WILLEFT IN</li></ul>	11)	Region: UTHUKELA		
<ul> <li>INBOUND.</li> <li>FROM LYELL STREET TAXI RANK TURN LEFT INTO QUEEN STREET. TURN INTO LYELL STREET, TURN LEFT INTO CRAWSHAW ROAD, CRAWSHAW ROAD, CRAWSHAW ROAD, INTO INTO INTO INTO INTO AND PROCEED ALONG NEWCASTLE ROAD NTI AND TURN LEFT INTO ATTEN STREET. AND TURN IN KIRKLAND STREET TURN RIGHT INTO NEWCASTLE FAXI RANK IN TERMINUS STREET. AND TURN INKINITO TERMINUS STREET. TURN RIGHT INTO ATTEN STREET, TURN RIGHT INTO AND ALONG THOMPSON ROAD INTO ILLING R AND DENO CONSTITUTION TO AND END ALONG THOMPSON ROAD INTO ILLING R AND DENO CONSTITUTION TAXI RANK.</li> <li>12.000F2202C10051117 - LADYSMITH TO GREYTOWN.</li> <li>NIBOUND.</li> <li>FROM UYELL STREET TAXI RANK TURN LEFT INTO MUDEN ROAD AND TURN RIGHT INTO BULL STREET, TURN INTO ILLING RANK IN GREYTON OUTBOUND.</li> <li>FROM UMELANGENI TAXI RANK TURN RIGHT INTO BELL STREET, TURN RIGHT INTO BULL STREET AT RANK.</li> <li>12.000F2202D10051113 - LADYSMITH TO HUDE ROAD AND TURN REFT INTO NI AND PROCEED ALONG NIT, TURN RIGHT INTO RIGHT ROAD RIGG ROCEED ALONG RIGG AND TURN LEFT INTO NI AND PROCEED ALONG NIT, TURN RIGHT INTO RIGHT ROAD RIGG, RROCEED ALONG RIGG AND TURN LEFT INTO REFT ROAD RIGG ROME STREET, TURN RIGHT INTO RIGHT ROAD RIGG, RROCEED ALONG RIGG, RROCEED ALON</li></ul>	12.1	FROM LYELL STREET TAXI RANK, TURN LEFT INTO LYELL STREET, ALC PROCEED ALONG R616, TURN LEFT INTO R74, TURN LEFT INTO KINGS STREET, ALONG WEST STREET, TURN LEFT INTO APPROVED TAXI RA INTO HIGH STREET, TURN RIGHT INTO SHAWATT STREET, TURN RIGH R74, TURN RIGHT INTO R616, PROCEED ALONG R616, TURN LEFT INTO	WAY STREET NK IN BERGV IT INTO SOUT	, TURN RIGHT INTO SOUTH STREET, TURN LEFT INTO WEST ILLE OUTBOUND: FROM APPROVED TAXI RANK IN BERGVILLE, H STREET, TURN LEFT INTO KINGSWAY STREET, TURN RIGHT INTO
FROM LYELL STREET TAXI RANK TURN LEFT INTO QUEEN STREET, TURN INTO LYELL STREET, TURN LEFT INTO ATTEM STREET AND TURN INTO REWARSTLE ROAD INTO NITI AND PROCEED ALDING INSVOASTLE ROAD INTI AND TURN LEFT INTO ATTEM STREET AND TURN INTO REWARSTLE FANA INTO TRANSING STREET.           OUTBOUND.         FROM INTO ANY MAKENT TERMINUS STREET AND TURN LEFT INTO KIRKLAND STREET. TURN RIGHT INTO ATTEM STREET, TURN RIGHT INTO ALD INTO LYELL STREET TAXI RANK.           12.3         21008F2202C710051117 - LADYSMITH TO GREYTOWN.           INBOUND.         FROM LYELL STREET TAXI RANK TURN LEFT INTO QUEEN STREET, TURN RIGHT INTO TO BELL STREET, TURN RIGHT INTO RIS AND TURN LEFT INTO RIVEL STREET, TURN RIGHT INTO RIS AND TURN LEFT INTO RIVEL STREET, TURN RIGHT INTO BELL STREET, TURN RIGHT INTO MULANGENI TAXI RANK IN GREYTON OUTBOUND.           FROM LYELL STREET TAXI RANK TURN RIGHT INTO BELL STREET, TURN RIGHT INTO MUDEN ROAD AND PROCEED ALONG NIL, ANNK IN GREYTON OUTBOUND.           NTO AT TURN RIGHT INTO RIGHT INTO BELL STREET, TURN LEFT INTO MUDEN ROAD AND PROCEED ALONG NIL, TURN INTO TAXI RANK, TURN LEFT INTO OUEEN STREET, TURN RIGHT INTO KING STREET, CAUNG MIL, ANGKING STREET, CAUNG RIGG AND TURN LEFT INTO AND PROCEED ALONG NIL, TURN RIGHT INTO KING STREET, CAUNG RIGG AND TURN LEFT INTO CHARANAKING GREYTON           124         21008F2202DRO0051113 - LADYSMITH TO HARRISMITH.           NBOUND.         FROM LYELL STREET TAXI RA	12.2	2100BF2100F510051118 - LADYSMITH TO NEWCASTLE.		
<ul> <li>ROAD TURN INTO NEWCASTLE ROAD INTO NIT AND PROCEED ALONG NEWCASTLE ROAD NIT AND TURN LEFT INTO ATTEN STREET AND TURN INTO REMINIST TERMINUS STREEL.</li> <li>OUTBOUND.</li> <li>FROM NEWCASTLE TAXI RANK IN TERMINUS STREET AND TURN LEFT INTO KIRKLAND STREET, TURN RIGHT INTO ATTEN STREET, TURN RIGHT INTO ALPREST.</li> <li>21005720202710051117 - LADYSMITH TO GREYTOWN.</li> <li>INBOUND.</li> <li>FROM LYELL STREET TAXI RANK TURN LEFT INTO QUEEN STREET, TURN INTO LYELL STREET, TURN LEFT INTO NITA NAD PROCEED ALONG AND TURN RIGHT INTO ALPREST.</li> <li>PROM LYELL STREET TAXI RANK TURN LEFT INTO QUEEN STREET, TURN INTO LYELL STREET, TURN LEFT INTO NITA NAD PROCEED ALONG AND TURN RIGHT INTO BELL STREET, TURN LEFT INTO MUDEN ROAD AND DROCEED ALONG AND TURN RIGHT INTO BELL STREET, TURN LEFT INTO MUDEN ROAD AND PROCEED ALONG AND TURN RIGHT INTO BELL STREET, TURN LEFT INTO MUDEN ROAD AND PROCEED ALONG AND TURN RIGHT INTO BELL STREET, TURN LEFT INTO NITA MAD PROCEED ALONG MUDEN ROAD AND TURN RIGHT INTO BELL STREET, TURN LEFT INTO NITA MAD PROCEED ALONG MUDEN ROAD AND TURN RIGHT INTO RIGHT INTO BELL STREET, TURN LEFT INTO NITA MAD PROCEED ALONG MUDEN ROAD AND TURN RIGHT INTO RIGHT INTO RIGHT INTO RIGHT ROAD AND TURN RIGHT INTO RIGHT INTO RIGHT RIGHT INTO RIGHT ROAD AND TURN RIGHT INTO RIGHT RIGHT INTO RIGHT RIGHT ROAD RIGH ROAD AND TURN RIGHT INTO RIGHT RIGHT RIGHT RIGHT RIGHT ROAD RIGHT ROAD RIGH ROAD AND TURN RIGHT RIGHT RIGHT RIGHT RIGHT RIGHT ROAD RIGHT RIGHT ROAD RIG</li></ul>		INBOUND.		
<ul> <li>FROM NEWCASTLE TAXI RANK IN TERMINUS STREET AND TURN LEFT INTO KIRKLAND STREET, TURN RIGHT INTO ATTEN STREET, TURN RIGHT INTO ALONG INTO LING INTO AND INTO LING INTO AND INTO ALONG INTO</li></ul>		ROAD TURN INTO NEWCASTLE ROAD INTO N11 AND PROCEED ALONG	<b>NEWCASTLE</b>	
<ul> <li>NEWCASTLE ROAD N11. PROCEED ALONG NEWCASTLE ROAD N11 TURN RIGHT INTO THOMPSON ROAD ALONG THOMPSON ROAD INTO ILLING IN AND PROPEND AND INTO ILLING IN AND PROF AND TURN RIGHT INTO ALPERED STREET AND TURN LEFT INTO CRAWSHAW ROAD INTO LYELL STREET TAXI RANK.</li> <li>2100BF2202C710051117 - LADYSMITH TO GREYTOWN.</li> <li>INBOUND.</li> <li>FROM LYELL STREET TAXI RANK TURN LEFT INTO OUEEN STREET, TURN INTO LYELL STREET, TURN INTO UNHLANGEINI TAXI RANK IN GREYTOW.</li> <li>OUTBOUND.</li> <li>FROM UNHLANGENI TAXI RANK TURN RIGHT INTO BELL STREET, TURN RIGHT INTO BOAD AND PROCEED ALONG MUDEN ROAD AND TURN RIGHT INTO BELL STREET, TURN INTO UMHLANGEINI TAXI RANK IN GREYTOW.</li> <li>OUTBOUND.</li> <li>FROM UMHLANGENI TAXI RANK TURN RIGHT INTO BELL STREET, TURN LEFT INTO MUDEN ROAD AND PROCEED ALONG MUDEN ROAD AND TURN INTO TURN INTO UMHLANGEINI TAXI RANK IN GREYTOW.</li> <li>TANK AND TURN RIGHT INTO AND PROCEED ALONG RUDA ROAD AND TURN REFT INTO N11 AND PROCEED ALONG N11, TURN INTO LYELL STREET TAXI RANK. TURN RIGHT INTO BELL STREET, TURN LEFT INTO N11 AND PROCEED ALONG N11, TURN INTO LYELL STREET TAXI RANK. TURN RIGHT INTO ARRISMITH.</li> <li>INBOUND.</li> <li>INBOUND.</li> <li>LADYSMITHVERMAMBITHI TO HARRISMITH.</li> <li>INBOUND.</li> <li>LADYSMITHVERMAMBITHI TAXI RANK IN MARCHECHNIA STREET, TURN LEFT INTO LYELL STREET. TURN RIGHT INTO PORT ROAD, OR FROM INTO LYELL STREET TAXI RANK. TURN LEFT INTO OUEEN STREET, TURN LEFT INTO LYELL STREET ROAD RIO3, INTO HARRISMITH TA ARANK IN MARCLEECHNIA STREET.</li> <li>OUTBOUND.</li> <li>FROM HARRISMITH TAXI RANK IN MARCHECHNIA STREET CORNER, GARVODE STREET, INTO HARRISMITH ROAD RIO3, INTO HARRISMITH TO ARRISMITH TAXI RANK.</li> <li>200BOUND.</li> <li>FROM LYELL STREET TAXI RANK. TURN LEFT INTO OUEEN STREET. TURN RIGHT INTO REGAD RIO3, PROCEED ALONG TURN RIGHT INTO REGAD RIO3, PROCEED ALONG RIFEET, TURN RIGHT INTO RIO3, PROCEED ALONG RIFTET, TURN RIGHT INTO ROAD RIO3, INTO HARRISMITH TO ARRISMITH TO LYE</li></ul>		OUTBOUND.		
<ul> <li>INBOUND.</li> <li>FROM LYELL STREET TAXI RANK TURN LEFT INTO QUEEN STREET, TURN INTO LYELL STREET, TURN LEFT INTO N'I AND PROCEED ALONG N'I A N'TO MUDEN ROAD AND TURN RIGHT INTO BELL STREET, TURN INTO UMHLANGEINI TAXI RANK IN GREYTON OUTBOUND.</li> <li>FROM UMHLANGEIN TAXI RANK TURN RIGHT INTO BELL STREET, TURN LEFT INTO MUDEN ROAD AND PROCEED ALONG MUDEN ROAD AND TURN RIGHT INTO BELL STREET, TURN NEDT INTO MUDEN ROAD AND PROCEED ALONG MUDEN ROAD AND TURN RIGHT INTO RIGHT ROAD AND TURN RIGHT INTO BELL STREET TAXI RANK.</li> <li>2100BF2202DH00051113 - LADYSMITH TO HARRISMITH.</li> <li>INBOUND.</li> <li>LADYSMITH/EMNAMBITHI TO HARRISMITH PROCEED ALONG HARRISMITH HOAD RIG3, PROCEED ALONG HARRISMITH ROAD RIG3, INTO HARRISMITH ROAD RIG3, INTO HARRISMITH AND RIGHT INTO KING STREET, ALONG KING STREET, AURING AND AND AND AND AND AND AND AND AND AND</li></ul>		NEWCASTLE ROAD N11. PROCEED ALONG NEWCASTLE ROAD N11 TU	RN RIGHT INT	O THOMPSON ROAD ALONG THOMPSON ROAD INTO ILLING ROAD
<ul> <li>FROM LYELL STREET TAXI RANK TURN LEFT INTO QUEEN STREET, TURN INTO LYELL STREET, TURN INTO UMHLANGEINI TAXI RANK ING REYTON OUTBOUND.</li> <li>FROM UMHLANGEINI TAXI RANK TURN RIGHT INTO BELL STREET, TURN LEFT INTO MUDEN ROAD AND TURN RIGHT INTO BELL STREET, TURN INTO UMHLANGEINI TAXI RANK ING REYTON OUTBOUND.</li> <li>FROM UMHLANGEINI TAXI RANK TURN RIGHT INTO BELL STREET, TURN LEFT INTO MUDEN ROAD AND PROCEED ALONG MUDEN ROAD AND TURN INTO LYELL STREET TAXI RANK.</li> <li>12.4 21008F2202DH00051113 - LADYSMITH TO HARRISMITH.</li> <li>INBOUND.</li> <li>LADYSMITHET TAXI RANK TURN LEFT INTO QUEEN STREET, TURN LEFT INTO KEATES STREET. TURN RIGHT INTO PORT ROAD, OR FROM INTEL STREET TAXI RANK. TURN LEFT INTO QUEEN STREET, TURN LEFT INTO LYELL STREET. TURN RIGHT INTO PORT ROAD, OR FROM INTEL STREET TAXI RANK. TURN LEFT INTO QUEEN STREET, TURN LEFT INTO LYELL STREET. TURN RIGHT INTO KING STREET. ALONG KING STREET. ALONG KING STREET. OF ORT ROAD, INTO HARRISMITH ROAD R103, PROCEED ALONG HARRISMITH ROAD R103, INTO HARRISMITH ROAD R103, INTO HARRISMITH ROAD R103, INTO HARRISMITH ROAD R103, PROCEED ALONG HARRISMITH ROAD R103, INTO HARRISMITH TO ALDYSMITH/EMANABITH TO ALDYSMITH/EMANABITH TO ROAD R103, PROCEED ALONG HARRISMITH ROAD R103, INTO HARRISMITH TO ALDYSMITH/EMANABITH TO MINTERTON R0AD R103, INTO PORT ROAD, INTO KING STREET, ALONG KING STREET, TURN RIGHT INTO HARRISMITH STREET. COUTBOUND.</li> <li>FROM HARRISMITH TAXI RANK IN MARCHECHNIA STREET CORNER, GARVODE STREET, TURN RIGHT INTO ALDYSMITH/EMANABITH TO ALDYSMITH/EMANABITH TO ALONG R103, INTO PORT ROAD, INTO KING STREET, TURN RIGHT INTO ARGHT INTO NO R103, PROCEED ALONG R103, INTO PORT ROAD, INTO KING STREET, TURN RIGHT INTO R104 R18/SMITH STREET TAXI RANK.</li> <li>21008F2202F10051116 - LADYSMITH/EMANABITH TO UNITERTON R0AD R600 PROCEED ALONG R600 TURN RIGHT INTO R616 PROCEED ALONG R616 TURN LEFT INTO NITO R104 R18/SMITH STREET TAXI RANK.</li> <li>2100BF2202F10051119 - LADYSMITH TO DUDES TAKET, TURN RIGHT INTO R600 PR</li></ul>	12.3	2100BF2202C710051117 - LADYSMITH TO GREYTOWN.		
<ul> <li>INTO RIOS AND TURN LEFT INTO R74 INTO MUDEN ROAD AND TURN RIGHT INTO BELL STREET, TURN INTO UMHLANGEINI TAXI RANK IN GREYTOV OUTBOUND.</li> <li>FROM UMHLANGENI TAXI RANK TURN RIGHT INTO BELL STREET, TURN LEFT INTO MUDEN ROAD AND PROCEED ALONG MUDEN ROAD AND TURN INTO R74 TURN RIGHT INTO RIGHT INTO BELL STREET, TURN LEFT INTO NI AND PROCEED ALONG NI1, TURN INTO LYELL STREET TAXI RANK.</li> <li>12.4 21008F2202DH00051113 - LADYSMITH TO HARRISMITH.</li> <li>INBOUND.</li> <li>LADYSMITHEMNAMBITHI TO HARRISMITH.</li> <li>FROM LYELL STREET TAXI RANK, TURN LEFT INTO QUEEN STREET, TURN LEFT INTO KEATES STREET, TURN RIGHT INTO PORT ROAD, OR FROM INTELEST RET TAXI RANK, TURN LEFT INTO QUEEN STREET, TURN LEFT INTO KARES STREET, TURN RIGHT INTO FORT ROAD, OR FROM INTO HARRISMITH FOO DATE ROAD RIGS, INTO HARRISMITH FOO DATE ROAD, OR FROM INTO HARRISMITH ROAD RIGS, INTO HARRISMITH FOO DEED ALONG HARRISMITH ROAD RIGS, INTO HARRISMITH ROAD RIGS, INTO HARRISMITH TAXI RANK IN MARCHECHNIA STREET.</li> <li>OUTBOUND.</li> <li>FROM HARRISMITH ATAXI RANK IN MARCHECHNIA STREET CORNER, GARVODE STREET, INTO HARRISMITH STREET ROAD RIGS, INTO HARRISMITH TAXI RANK IN MARCHECHNIA STREET. ALONG KING STREET, TURN LEFT INTO LYELL STREET RANK.</li> <li>2100BF2202V10051116 - LADYSMITHERNAMBITHI TO UNITERTON REPET, TURN LEFT INTO HARRISMITH STREET RANK.</li> <li>12.5 2100BF2202V10051116 - LADYSMITHEMAMBITHI TO QUEEN STREET, TURN LEFT INTO LYELL STREET TURN LEFT INTO RIGHT INTO RIGH ROAD AND TURN RIGHT INTO RIGHT INTO</li></ul>		INBOUND.		
<ul> <li>FROM UMHLANGENI TAXI RANK TURN RIGHT INTO BELL STREET, TURN LEFT INTO MUDEN ROAD AND PROCEED ALONG MUDEN ROAD AND TURN INTO R74 TURN RIGHT INTO R103 PROCEED ALONG R103 AND TURN LEFT INTO N11 AND PROCEED ALONG N11, TURN INTO LYELL STREET TAXI RANK.</li> <li>12.4 2100BF2202DH00051113 - LADYSMITH TO HARRISMITH.</li> <li>INBOUND.</li> <li>LADYSMITH/EMNAMBITHI TO HARRISMITH</li> <li>FROM UWHLANGEN TAXI RANK, TURN LEFT INTO QUEEN STREET, TURN LEFT INTO KEATES STREET, TURN RIGHT INTO PORT ROAD, OR FROM LYELL STREET TAXI RANK, TURN LEFT INTO QUEEN STREET, TURN LEFT INTO LYELL STREET, TURN RIGHT INTO KING STREET, ALONG KING STR INTO FORT ROAD, INTO HARRISMITH ROAD R103, INTO HARRISMITH TO RANK IN MARCLEECHNIA STREET.</li> <li>QUTBOUND.</li> <li>FROM HARRISMITH FAXI RANK TURN ARCHECHNIA STREET CORNER, GARVODE STREET, INTO HARRISMITH STREET ROAD R103, INTO HARRISMITH TO KING STREET.</li> <li>PROM HARRISMITH FAXI RANK TURN LEFT INTO CUES STREET, ALONG KING STREET, TURN RIGHT INTO LYELL STREET TAXI RANK.</li> <li>2100BF2202EV10051116 - LADYSMITH/EMNAMBITHI TO WINTERTON</li> <li>FROM LYELL STREET TAXI RANK TURN LEFT INTO OWER STREET, TURN LEFT INTO LYELL STREET TAXI RANK.</li> <li>2100BF2207BV10051116 - LADYSMITH/EMNAMBITHI TO WINTERTON ROAD R616 PROCEED ALONG R600 TURN RIGHT INTO R616 TURN LEFT INTO R74, AND TURN RIGHT INTO R616 TURN LEFT INTO R74 AND TURN RIGHT INTO R616 TURN LEFT INTO R11 AND TURN RIGHT INTO LYELL STREET, TURN LEFT INTO R11 AND TURN RIGHT INTO LYELL STREET, TURN LEFT INTO R11 AND TURN RIGHT INTO LYELL STREET, TURN LEFT INTO R616 TURN RIGHT INTO R616 TURN LEFT INTO R616 TURN LEFT INTO R616 TURN LEFT INTO R616 TURN LEFT INTO R616 TURN RIGHT I</li></ul>		FROM LYELL STREET TAXI RANK TURN LEFT INTO QUEEN STREET, TU INTO R103 AND TURN LEFT INTO R74 INTO MUDEN ROAD AND TURN R	JRN INTO LYE IIGHT INTO BE	LL STREET, TURN LEFT INTO N11 AND PROCEED ALONG N11 AND LL STREET, TURN INTO UMHLANGEINI TAXI RANK IN GREYTOWN.
<ul> <li>INTO R74 TURN RIGHT INTO R103 PROCEED ALONG R103 AND TURN LEFT INTO N11 AND PROCEED ALONG N11, TURN INTO LYELL STREET TAXI RANK.</li> <li>12.4 2100BF2202DH00051113 - LADYSMITH TO HARRISMITH.</li> <li>INBOUND.</li> <li>LADYSMITH/EMNAMBITHI TO HARRISMITH FROM LYELL STREET TAXI RANK, TURN LEFT INTO OUEEN STREET, TURN LEFT INTO KEATES STREET, TURN RIGHT INTO PORT ROAD, OR FROM, INTO HARRISMITH TO ANRRISMITH FOOD R103, PROCEED ALONG HARRISMITH ROAD R103 INTO HARRISMITH ROAD R103, INTO HARRISMITH FOAD R103, PROCEED ALONG HARRISMITH ROAD R103, INTO HARRISMITH ROAD R103, PROCEED ALONG HARRISMITH ROAD R103, INTO HARRISMITH ROAD R103, PROCEED ALONG HARRISMITH ROAD R103, INTO HARRISMITH TAXI RANK, IN MARCHECHNIA STREET CORNER, GARVODE STREET, INTO HARRISMITH STREET ROAD R103, PROCEED ALONG HARRISMITH ROAD R103, INTO PORT ROAD, INTO KING STREET, ALONG KING STREET, TURN RIGHT INTO LYELL STREET ROAD R103, PROCEED ALONG HARRISMITH ROAD R103, INTO PORT ROAD, INTO KING STREET, ALONG KING STREET, TURN RIGHT INTO LYELL STREET ROAD R103, PROCEED ALONG HARRISMITH ROAD R103, INTO PORT ROAD, INTO KING STREET, TURN LEFT INTO LYELL STREET, TURN LEFT INTO N11 AND PROCEED ALONG HARRISMITH ROAD R103, INTO PORT ROAD, INTO KING STREET, TURN LEFT INTO LYELL STREET, TURN LEFT INTO N11 AND PROCEED ALONG FROM LYELL STREET TAXI RANK.</li> <li>2100BF2202EV10051116 - LADYSMITH/EMAMBITH TO WINTERTON RIGHT INTO LYELL STREET, TURN LEFT INTO N11 AND PROCEED ALONG R16 TURN LEFT INTO R14 AND TURN RIGHT INTO WINTERTON TAXI RANK.</li> <li>OUTBOUND: FROM LYELL STREET TAXI RANK TURN LEFT INTO R74, TURN RIGHT INTO R600 PROCEED ALONG R600 TURN RIGHT INTO R616 TURN LEFT INTO R17 TURN LEFT INTO N11 AND PROCEED ALONG N11 AND TURN RIGHT INTO R600 PROCEED ALONG R600 TURN RIGHT INTO R616 TURN LEFT INTO R17 AND TURN RIGHT INTO NARRARLANDMAN STREET, TURN RIGHT INTO LYELL STREET, TURN INTO CRAWSHAW ROAD INTO NEWCASTLE ROAD N11 PROCEED TAXI RANK TURN LEFT INTO R14 AND TURN RIGHT INTO R602 ROAD FLANDSLAAGTE ALONG R602 ROAD TURN RIGHT INT</li></ul>		OUTBOUND.		
<ul> <li>INBOUND.</li> <li>LADYSMITH/EMNAMBITHI TO HARRISMITH FROM LYELL STREET TAXI RANK, TURN LEFT INTO QUEEN STREET, TURN LEFT INTO KEATES STREET, TURN RIGHT INTO PORT ROAD, OR FROM LYELL STREET TAXI RANK, TURN LEFT INTO QUEEN STREET, TURN LEFT INTO LYELL STREET, TURN RIGHT INTO KING STREET, ALONG KING STR INTO PORT ROAD, INTO HARRISMITH ROAD R103, PROCEED ALONG HARRISMITH ROAD R103 INTO HARRISMITH ROAD R103, INTO HARRISMITH FOR THE ROAD R103, INTO PORT ROAD, INTO KING STREET CORNER, GARVODE STREET, INTO HARRISMITH STREET ROAD R103, PROCEED ALONG HARRISMITH ROAD R103, INTO PORT ROAD, INTO KING STREET, ALONG KING STREET, TURN RIGHT INTO LYELL STREET ROAD R103, INTO PORT ROAD, INTO WINTERTON HARRISMITH ROAD R103, INTO PORT ROAD, INTO KING STREET, TURN LEFT INTO LYELL STREET, TURN LEFT INTO N11 AND PROCEED ALONG HUND HARRISMITH ROAD R103, INTO PORT ROAD, INTO KING STREET, TURN LEFT INTO LYELL STREET, TURN LEFT INTO N11 AND PROCEED ALONG R616 TURN LEFT INTO WINTERT INTO R31 RANK TURN LEFT INTO R74, TURN RIGHT INTO R600 PROCEED ALONG R600 TURN RIGHT INTO R616 TURN RIGHT INTO WINTERT ON TAXI RANK TURN LEFT INTO R74, TURN RIGHT INTO R600 PROCEED ALONG R600 TURN RIGHT INTO R616 TURN LEFT INTO R11 TURN RIGHT INTO R616 TURN LEFT INTO R74, TURN RIGHT INTO R600 PROCEED ALONG R600 TURN RIGHT INTO R616 TURN LEFT INTO R11 TURN RIGHT INTO R616 TURN LEFT INTO DUNDEE.</li> <li>2100BF2207BP10051119 - LADYSMITH TO DUNDEE.</li> <li>1NBOUND.</li> <li>FROM LYELL STREET TAXI RANK TURN LEFT INTO QUEEN STREET, TURN INTO LYELL STREET, TURN INTO CRAWSHAW ROAD INTO NEWCASTLE ROAD N11 PROCEED ALONG NEWCASTLE ROAD N11 AND TURN RIGHT INTO R620 ROAD ELANDSLAAGTE ALONG R602 ROAD TURN RIGHT INTO R110 TO R610 AND TURN RIGHT INTO R110 TO R610 AND TURN RIGHT INTO R610 AND TURN RIGHT INTO R610 AND PROCEED ALONG R60</li></ul>		INTO R74 TURN RIGHT INTO R103 PROCEED ALONG R103 AND TURN L		
<ul> <li>LADYSMITH/EMNAMBITHI TO HARRISMITH FROM LYELL STREET TAXI RANK, TURN LEFT INTO QUEEN STREET, TURN LEFT INTO KEATES STREET, TURN RIGHT INTO PORT ROAD, OR FROM, LYELL STREET TAXI RANK, TURN LEFT INTO QUEEN STREET, TURN LEFT INTO KEATES STREET, TURN RIGHT INTO PORT ROAD, OR FROM, LYELL STREET TAXI RANK, TURN LEFT INTO QUEEN STREET, TURN LEFT INTO LYELL STREET, TURN RIGHT INTO KING STREET, ALONG KING STR INTO PORT ROAD, INTO HARRISMITH ROAD R103, PROCEED ALONG HARRISMITH ROAD R103, INTO HARRISMITH ROAD R103, INTO HARRISMITH TA RANK IN MARCLEECHNIA STREET.</li> <li>OUTBOUND.</li> <li>FROM HARRISMITH TAXI RANK IN MARCHECHNIA STREET CORNER, GARVODE STREET, INTO HARRISMITH STREET ROAD R103, PROCEED ALONG HARRISMITH ROAD R103, INTO PORT ROAD, INTO KING STREET, ALONG KING STREET, TURN RIGHT INTO LYELL STREET ROAD R103, PROCEED ALONG HARRISMITH ROAD R103, INTO PORT ROAD, INTO KING STREET, ALONG KING STREET, TURN RIGHT INTO LYELL STREET RANK.</li> <li>21008F2202EV10051116 - LADYSMITH/EMNAMBITHI TO WINTERTON FROM LYELL STREET TAXI RANK TURN LEFT INTO QUEEN STREET, TURN LEFT INTO LYELL STREET, TURN LEFT INTO R14 AND PROCEED ALONG TURN RIGHT INTO R616 PROCEED ALONG R616 TURN LEFT INTO WINTERTON ROAD R616 PROCEED AND TURN LEFT INTO R74 AND TURN RIGHT INTO WINTERTON TAXI RANK.</li> <li>OUTBOUND: FROM WINTERTON TAXI RANK TURN LEFT INTO R74, TURN RIGHT INTO R600 PROCEED ALONG R600 TURN RIGHT INTO R616 TURN LEFT INTO R10 TURN LEFT INTO N11 AND PROCEED ALONG N11 AND TURN INTO LYELL STREET. TURN INTO CRAWSHAW ROAD INTO NEWCASTLE R600 N11 PROCEED ALONG NEWCASTLE ROAD N11 AND TURN INTO LYELL STREET, TURN INTO CRAWSHAW ROAD INTO NEWCASTLE R600 N11 PROCEED ALONG NEWCASTLE ROAD N11 AND TURN RIGHT INTO R614 AND STREET, TURN LEFT INTO SMITH STREET AND R020 TURN RIGHT INTO R020. TURN RIGHT INTO R020. TURN RIGHT INTO NEWCASTLE R600 N11 PROCEED ALONG NEWCASTLE ROAD N11 AND TURN RIGHT INTO NEOS PROCEED ALONG R614 TURN LEFT INTO R020. TURN RIGHT INTO MRIGHT INTO SMITH STREET, AND RIGHT INTO DUNDE TAXI RANK.</li></ul>	12.4	2100BF2202DH00051113 - LADYSMITH TO HARRISMITH.		
<ul> <li>FROM LYELL STREET TAXI RANK, TURN LEFT INTO QUEEN STREET, TURN LEFT INTO KEATES STREET, TURN RIGHT INTO FORT ROAD, OR FROM LYELL STREET TAXI RANK, TURN LEFT INTO QUEEN STREET, TURN LEFT INTO YELL STREET, TURN RIGHT INTO KING STREET, ALONG KING STR INTO PORT ROAD, INTO HARRISMITH ROAD R103, PROCEED ALONG HARRISMITH ROAD R103 INTO HARRISMITH ROAD R103, INTO HARRISMITH TA RANK IN MARCLEECHNIA STREET.</li> <li>OUTBOUND.</li> <li>FROM HARRISMITH TOAD, INTO PORT ROAD, INTO KING STREET CORNER, GARVODE STREET, INTO HARRISMITH STREET ROAD R103, PROCEED ALONG HARRISMITH ROAD R103, INTO PORT ROAD, INTO KING STREET, ALONG KING STREET, TURN RIGHT INTO LYELL STREET ROAD R103, PROCEED ALONG HARRISMITH ROAD R103, INTO PORT ROAD, INTO KING STREET, ALONG KING STREET, TURN RIGHT INTO LYELL STREET ROAD R103, PROCEED ALONG HARRISMITH ROAD R103, INTO PORT ROAD, INTO KING STREET, ALONG KING STREET, TURN RIGHT INTO LYELL STREET ROAD R103, PROCEED ALONG HARRISMITH ROAD R103, INTO PORT ROAD, INTO KING STREET, ALONG KING STREET, TURN RIGHT INTO LYELL STREET ROAD R103, PROCEED ALONG TURN RIGHT INTO PORT ROAD, INTO KING STREET, TURN LEFT INTO LYELL STREET, TURN LEFT INTO N11 AND PROCEED ALONG R000 TURN RIGHT INTO R11 AND PROCEED ALONG R000 TURN RIGHT INTO R11 AND PROCEED ALONG R01 TURN LEFT INTO R14 AND TURN LEFT INTO R14 AND TURN RIGHT INTO R0AD R610 PROCEED ALONG R600 TURN RIGHT INTO R616 TURN LEFT INTO R16 TURN LEFT INTO R14, TURN LEFT INTO R10 TURN LEFT INTO R16 TURN LEFT INTO R17 TURN LEFT INTO R14, TURN INTO LYELL STREET UNTIL THE TAXI RANK.</li> <li>2100BF2207BP10051119 - LADYSMITH TO DUNDEE.</li> <li>INBOUND.</li> <li>FROM LYELL STREET TAXI RANK TURN LEFT INTO QUEEN STREET, TURN INTO LYELL STREET, TURN INTO CRAWSHAW ROAD INTO NEWCASTLE ROAD N11 AND TURN RIGHT INTO R602 ROAD ELANDSLAAGTE ALONG R602 ROAD TURN RIGHT INTO R602 ROAD TURN RIGHT INTO R602 ROAD LURN RIGHT INTO R602 ROAD TURN RIGHT INTO R602 ROAD TURN RIGHT INTO R602 TURN RIGHT INTO R602 TURN RIGHT INTO R602 TURN RIGHT INTO R602 TURN RIGHT I</li></ul>		INBOUND.		
<ul> <li>FROM HARRISMITH TAXI RANK IN MARCHECHNIA STREET CORNER, GARVODE STREET, INTO HARRISMITH STREET ROAD R103, PROCEED ALONG HARRISMITH ROAD R103, INTO PORT ROAD, INTO KING STREET, ALONG KING STREET, TURN RIGHT INTO LYELL STREET RANK.</li> <li>12.5 2100BF2202EV10051116 - LADYSMITH/EMNAMBITHI TO WINTERTON FROM LYELL STREET TAXI RANK TURN LEFT INTO QUEEN STREET, TURN LEFT INTO LYELL STREET, TURN LEFT INTO N11 AND PROCEED ALONG TURN RIGHT INTO R616 PROCEED AND TURN LEFT INTO R74 AND TURN RIGHT INTO WINTERTON TAXI RANK.</li> <li>OUTBOUND: FROM WINTERTON TAXI RANK TURN LEFT INTO R74, TURN RIGHT INTO R600 PROCEED ALONG R600 TURN RIGHT INTO R616 TURN LEFT INTO R74, AND TURN RIGHT INTO R616 TURN LEFT INTO R74 AND TURN RIGHT INTO R616 TURN LEFT INTO R74 INTO R74, TURN RIGHT INTO R600 PROCEED ALONG R600 TURN RIGHT INTO R616 TURN LEFT INTO R74 AND TURN RIGHT INTO R610 TURN RIGHT INTO R616 TURN LEFT INTO R74 AND TURN RIGHT INTO R610 PROCEED ALONG R600 TURN RIGHT INTO R616 TURN LEFT INTO R74 AND TURN RIGHT INTO R600 PROCEED ALONG R600 TURN RIGHT INTO R616 TURN LEFT INTO R74 AND TURN RIGHT INTO R600 PROCEED ALONG R600 TURN RIGHT INTO R616 TURN LEFT INTO R74 AND TURN RIGHT INTO R600 PROCEED ALONG R600 TURN RIGHT INTO R616 TURN LEFT INTO R74 AND TURN RIGHT INTO R600 PROCEED ALONG R600 TURN RIGHT INTO R616 TURN LEFT INTO R74.</li> <li>12.6 2100BF2207BP10051119 - LADYSMITH TO DUNDEE.</li> <li>INBOUND.</li> <li>FROM LYELL STREET TAXI RANK TURN LEFT INTO QUEEN STREET, TURN INTO LYELL STREET, TURN INTO CRAWSHAW ROAD INTO NEWCASTLE R0AD N11 AND TURN RIGHT INTO R602 ROAD ELANDSLAAGTE ALONG R602 ROAD TURN RIGHT INTO R604 R012 ROAD TURN RIGHT INTO R602 TURN RIGHT INTO R602 ROAD TURN RIGHT INTO R602 TURN RIGHT INTO R604 R012 R010 R010 R010 R010 R010 R010 R010</li></ul>		FROM LYELL STREET TAXI RANK, TURN LEFT INTO QUEEN STREET, TU LYELL STREET TAXI RANK, TURN LEFT INTO QUEEN STREET, TURN LE INTO PORT ROAD, INTO HARRISMITH ROAD R103, PROCEED ALONG H	EFT INTO LYEI	L STREET, TURN RIGHT INTO KING STREET, ALONG KING STREET,
<ul> <li>HARRISMITH ROAD R103, INTO PORT ROAD, INTO KING STREET, ALÓNG KING STREET, TURN RIGHT INTO LÝELL STREET RANK.</li> <li>12.5 2100BF2202EV10051116 - LADYSMITH/EMNAMBITH TO WINTERTON FROM LYELL STREET TAXI RANK TURN LEFT INTO QUEEN STREET, TURN LEFT INTO LYELL STREET, TURN LEFT INTO N11 AND PROCEED ALONG TURN RIGHT INTO R616 PROCEED ALONG R616 TURN LEFT INTO WINTERTON ROAD R616 PROCEED AND TURN LEFT INTO R74 AND TURN RIGHT INTO WINTERTON TAXI RANK.</li> <li>OUTBOUND: FROM WINTERTON TAXI RANK TURN LEFT INTO R74, TURN RIGHT INTO R600 PROCEED ALONG R600 TURN RIGHT INTO R616 TURN LEFT INTO R17, TURN LEFT INTO N11 AND PROCEED ALONG N11 AND TURN INTO LYELL STREET UNTIL THE TAXI RANK.</li> <li>12.6 2100BF2207BP10051119 - LADYSMITH TO DUNDEE.</li> <li>INBOUND.</li> <li>FROM LYELL STREET TAXI RANK TURN LEFT INTO QUEEN STREET, TURN INTO LYELL STREET, TURN INTO CRAWSHAW ROAD INTO NEWCASTLE ROAD N11 PROCEED ALONG NEWCASTLE ROAD N11 AND TURN RIGHT INTO R602 ROAD ELANDSLAAGTE ALONG R602 ROAD TURN RIGHT INTO R AND TURN RIGHT INTO R68 KARILANDMAN STREET, TURN LEFT INTO VICTORIA STREET, TURN LEFT INTO SMITH STREET AND PROCEED ALONG SMITH STREET AND TURN RIGHT INTO SMITH STREET, TURN INTO SMITH STREET, AND RIGHT INTO VICTORIA STREET R68. VICTORIA STREET R68 TURN LEFT INTO MUNDEE TAXI RANK.</li> <li>OUTBOUND.</li> <li>FROM DUNDEE TAXI RANK TURN RIGHT INTO SMITH STREET, TURN INTO SMITH STREET, AND RIGHT INTO VICTORIA STREET R68. VICTORIA STREET R68 TURN LEFT INTO R64 AND PROCEED ALONG R641 TURN LEFT INTO MICHT INTO NEWCASTLE ROAD N11 AND PROCEED ALONG NEWCASTLE ROAD N11 STREET, TURN INTO SMITH STREET, AND RIGHT INTO VICTORIA STREET R68. VICTORIA STREET R68 TURN LEFT INTO R64 AND PROCEED ALONG R641 TURN LEFT INTO R642 AND PROCEED ALONG R641 TURN LEFT INTO R642 NUR NGAN NGAA TURN LEFT INTO ALFFE R68 TURN LEFT INTO R644 AND PROCEED ALONG R641 TURN LEFT INTO R602. TURN RIGHT INTO KARILANDMAN STREET R68 TURN LEFT INTO R644 AND PROCEED ALONG R641 TURN LEFT INTO R602. TURN NTO NEWCASTLE ROAD N11 AND</li></ul>		OUTBOUND.		
<ul> <li>12.5 2100BF2202EV10051116 - LADYSMITH/EMNAMBITHI TO WINTERTON FROM LYELL STREET TAXI RANK TURN LEFT INTO QUEEN STREET, TURN LEFT INTO LYELL STREET, TURN LEFT INTO N11 AND PROCEED ALONG TURN RIGHT INTO R616 PROCEED ALONG R616 TURN LEFT INTO WINTERTON ROAD R616 PROCEED AND TURN LEFT INTO R74 AND TURN RIGHT INTO WINTERTON TAXI RANK.</li> <li>OUTBOUND: FROM WINTERTON TAXI RANK TURN LEFT INTO R74, TURN RIGHT INTO R600 PROCEED ALONG R600 TURN RIGHT INTO R616 TURN LEFT INTO R74 TURN LEFT INTO N11 AND PROCEED ALONG N11 AND TURN RIGHT INTO R600 PROCEED ALONG R600 TURN RIGHT INTO R616 TURN LEFT INTO R74 TURN LEFT INTO N11 AND PROCEED ALONG N11 AND TURN INTO LYELL STREET UNTIL THE TAXI RANK.</li> <li>12.6 2100BF2207BP10051119 - LADYSMITH TO DUNDEE.</li> <li>INBOUND.</li> <li>FROM LYELL STREET TAXI RANK TURN LEFT INTO QUEEN STREET, TURN INTO LYELL STREET, TURN INTO CRAWSHAW ROAD INTO NEWCASTLE ROAD N11 PROCEED ALONG NEWCASTLE ROAD N11 AND TURN RIGHT INTO R602 ROAD ELANDSLAAGTE ALONG R602 ROAD TURN RIGHT INTO RIGHT INTO RIGHT INTO R80 KARILANDMAN STREET, TURN LEFT INTO VICTORIA STREET, TURN LEFT INTO SMITH STREET AND TURN RIGHT INTO B80 KARILANDMAN STREET, TURN LEFT INTO VICTORIA STREET, TURN LEFT INTO SMITH STREET AND TURN LEFT INTO DUNDEE TAXI RANK.</li> <li>OUTBOUND.</li> <li>FROM DUNDEE TAXI RANK TURN RIGHT INTO SMITH STREET, TURN INTO SMITH STREET, AND RIGHT INTO VICTORIA STREET R68. VICTORIA STREET R68 TURN LEFT INTO MILEFT INTO RA02. TROM STREET R68. VICTORIA STREET R68 TURN LEFT INTO R602 ROAD R614 AND ROACEED ALONG R614 TURN LEFT INTO R602. TURN</li></ul>				
FROM WINTERTON TAXI RANK TURN LEFT INTO R74, TURN RIGHT INTO R600 PROCEED ALONG R600 TURN RIGHT INTO R616 TURN LEFT INTO R10         TURN LEFT INTO N11 AND PROCEED ALONG N11 AND TURN INTO LYELL STREET UNTIL THE TAXI RANK.         12.6       2100BF2207BP10051119 - LADYSMITH TO DUNDEE.         INBOUND.       FROM LYELL STREET TAXI RANK TURN LEFT INTO QUEEN STREET, TURN INTO LYELL STREET, TURN INTO CRAWSHAW ROAD INTO NEWCASTLE         ROAD N11 PROCEED ALONG NEWCASTLE ROAD N11 AND TURN RIGHT INTO R602 ROAD ELANDSLAAGTE ALONG R602 ROAD TURN RIGHT INTO NEWCASTLE         ROAD N11 PROCEED ALONG NEWCASTLE ROAD N11 AND TURN RIGHT INTO R602 ROAD ELANDSLAAGTE ALONG R602 ROAD TURN RIGHT INTO RIGHT INTO R604 ROAD TURN RIGHT INTO R68 KARILANDMAN STREET, TURN LEFT INTO VICTORIA STREET, TURN LEFT INTO SMITH STREET AND PROCEED ALONG SMITH STREET AND TURN LEFT INTO DUNDEE TAXI RANK.         OUTBOUND.       FROM DUNDEE TAXI RANK TURN RIGHT INTO SMITH STREET, TURN INTO SMITH STREET, AND RIGHT INTO VICTORIA STREET R68. VICTORIA STREET R68 TURN LEFT INTO R614 AND PROCEED ALONG R614 TURN LEFT INTO R602. TURN LEFT INTO NEWCASTLE ROAD N11 AND PROCEED ALONG R614 TURN LEFT INTO R602. TURN LEFT INTO NEWCASTLE ROAD N11 TURN LEFT INTO R604 AND DROP. OFF AND TURN RIGHT INTO ALFRED STREET PROCED ALONG R614 TURN LEFT INTO R602. TURN LEFT INTO NEWCASTLE ROAD N11 TURN LEFT INTO R604 AND DROP. OFF AND TURN RIGHT INTO ALFRED STREET PROCED ALONG ALFRED STREET AND TURN LEFT INTO CRAWSHAW ROAD	12.5	2100BF2202EV10051116 - LADYSMITH/EMNAMBITHI TO WINTERTON FROM LYELL STREET TAXI RANK TURN LEFT INTO QUEEN STREET, TU TURN RIGHT INTO R616 PROCEED ALONG R616 TURN LEFT INTO WINT	JRN LEFT INT	D LYELL STREET, TURN LEFT INTO N11 AND PROCEED ALONG N11,
INBOUND. FROM LYELL STREET TAXI RANK TURN LEFT INTO QUEEN STREET, TURN INTO LYELL STREET, TURN INTO CRAWSHAW ROAD INTO NEWCASTLE ROAD N11 PROCEED ALONG NEWCASTLE ROAD N11 AND TURN RIGHT INTO R602 ROAD ELANDSLAAGTE ALONG R602 ROAD TURN RIGHT INTO NEWCASTLE ROAD N11 PROCEED ALONG NEWCASTLE ROAD N11 AND TURN RIGHT INTO R602 ROAD ELANDSLAAGTE ALONG R602 ROAD TURN RIGHT INTO NEWCASTLE AND TURN RIGHT INTO R68 KARILANDMAN STREET, TURN LEFT INTO VICTORIA STREET, TURN LEFT INTO SMITH STREET AND PROCEED ALONG SMITH STREET AND TURN LEFT INTO DUNDEE TAXI RANK. OUTBOUND. FROM DUNDEE TAXI RANK TURN RIGHT INTO SMITH STREET, TURN INTO SMITH STREET, AND RIGHT INTO VICTORIA STREET R68. VICTORIA STR R68 TURN RIGHT INTO KARILANDMAN STREET R68 TURN LEFT INTO R614 AND PROCEED ALONG R614 TURN LEFT INTO R602. TURN LEFT INTO NEWCASTLE ROAD N11 AND PROCEED ALONG NEWCASTLE ROAD N11 TURN LEFT INTO R60A. FROM THOMPSON ROAD TURN NITO ILLING ROAD AND DROP OFF AND TURN RIGHT INTO ALFRED STREET PROCEED ALONG ALFRED STREET AND TURN LEFT INTO CRAWSHAW ROA		FROM WINTERTON TAXI RANK TURN LEFT INTO R74, TURN RIGHT INTO		
FROM LYELL STREET TAXI RANK TURN LEFT INTO QUEEN STREET, TURN INTO LYELL STREET, TURN INTO CRAWSHAW ROAD INTO NEWCASTLE ROAD N11 PROCEED ALONG NEWCASTLE ROAD N11 AND TURN RIGHT INTO R602 ROAD ELANDSLAAGTE ALONG R602 ROAD TURN RIGHT INTO R AND TURN RIGHT INTO R68 KARILANDMAN STREET, TURN LEFT INTO VICTORIA STREET, TURN LEFT INTO SMITH STREET AND PROCEED ALONG SMITH STREET AND TURN LEFT INTO DUNDEE TAXI RANK. OUTBOUND. FROM DUNDEE TAXI RANK TURN RIGHT INTO SMITH STREET, TURN INTO SMITH STREET, AND RIGHT INTO VICTORIA STREET R68. VICTORIA STR R68 TURN RIGHT INTO KARILANDMAN STREET R68 TURN LEFT INTO R614 AND PROCEED ALONG R614 TURN LEFT INTO R602. TURN LEFT INTO NEWCASTLE ROAD N11 AND PROCEED ALONG NEWCASTLE ROAD N11 TURN LEFT INTO R60A CONG R614 TURN LEFT INTO R60A TURN LEFT INTO ILLING ROAD AND DROP OFF AND TURN RIGHT INTO ALFRED STREET PROCEED ALONG ALFRED STREET AND TURN LEFT INTO CRAWSHAW ROAD	12.6	2100BF2207BP10051119 - LADYSMITH TO DUNDEE.		
ROAD N11 PROCEED ALONG NEWCASTLE ROAD N11 AND TURN RIGHT INTO R602 ROAD ELANDSLAAGTE ALONG R602 ROAD TURN RIGHT INTO R AND TURN RIGHT INTO R68 KARILANDMAN STREET, TURN LEFT INTO VICTORIA STREET, TURN LEFT INTO SMITH STREET AND PROCEED ALONG SMITH STREET AND TURN LEFT INTO DUNDEE TAXI RANK. OUTBOUND. FROM DUNDEE TAXI RANK TURN RIGHT INTO SMITH STREET, TURN INTO SMITH STREET, AND RIGHT INTO VICTORIA STREET R68. VICTORIA STR R68 TURN RIGHT INTO KARILANDMAN STREET R68 TURN LEFT INTO R614 AND PROCEED ALONG R614 TURN LEFT INTO R602. TURN LEFT INTO NEWCASTLE ROAD N11 AND PROCEED ALONG NEWCASTLE ROAD N11 TURN LEFT INTO R60A AND DROP. OF AND TURN RIGHT INTO CRAWSHAW ROA ILLING ROAD AND DROP OFF AND TURN RIGHT INTO ALFRED STREET PROCED ALONG ALFRED STREET AND TURN LEFT INTO CRAWSHAW ROA		INBOUND.		
FROM DUNDEE TAXI RANK TURN RIGHT INTO SMITH STREET, TURN INTO SMITH STREET, AND RIGHT INTO VICTORIA STREET R68. VICTORIA ST R68 TURN RIGHT INTO KARILANDMAN STREET R68 TURN LEFT INTO R614 AND PROCEED ALONG R614 TURN LEFT INTO R602. TURN LEFT INTO NEWCASTLE ROAD N11 AND PROCEED ALONG NEWCASTLE ROAD N11 TURN LEFT INTO THOMPSON ROAD. FROM THOMPSON ROAD TURN INTO ILLING ROAD AND DROP OFF AND TURN RIGHT INTO ALFRED STREET PROCEED ALONG ALFRED STREET AND TURN LEFT INTO CRAWSHAW ROA		ROAD N11 PROCEED ALONG NEWCASTLE ROAD N11 AND TURN RIGH AND TURN RIGHT INTO R68 KARILANDMAN STREET, TURN LEFT INTO V	T INTO R602 F	ROAD ELANDSLAAGTE ALONG R602 ROAD TURN RIGHT INTO R614
R68 TURN RIGHT INTO KARILANDMAN STREET R68 TURN LEFT INTO R614 AND PROCEED ALONG R614 TURN LEFT INTO R602. TURN LEFT INTO NEWCASTLE ROAD N11 AND PROCEED ALONG NEWCASTLE ROAD N11 TURN LEFT INTO THOMPSON ROAD. FROM THOMPSON ROAD TURN INTO ILLING ROAD AND DROP OFF AND TURN RIGHT INTO ALFRED STREET PROCEED ALONG ALFRED STREET AND TURN LEFT INTO CRAWSHAW ROA		OUTBOUND.		
		R68 TURN RIGHT INTO KARILANDMAN STREET R68 TURN LEFT INTO R NEWCASTLE ROAD N11 AND PROCEED ALONG NEWCASTLE ROAD N1 ILLING ROAD AND DROP OFF AND TURN RIGHT INTO ALFRED STREET	614 AND PRO 1 TURN LEFT	CEED ALONG R614 TURN LEFT INTO R602. TURN LEFT INTO INTO THOMPSON ROAD. FROM THOMPSON ROAD TURN INTO

		transport Department: Transport Province of KwaZulu-Natal	GAZETTE LGKZNG49-2023-MAR REGION: ALL
12.7	INBOUND FROM INTO HARRISMI ALONG MAMLOO APPROVED TAX ROAD, PROCEE	0051114 - LADYSMITH TO QWAQWA I LYELL STREET TAXI RANK, TURN LEFT IN TH R103, ALONG HARRISMITH R103 ROAD, DT STREET INTO PHUTHADITSHABA CORN RANK IN PHUTHADITSHABA, CORNER MA D ALONG R527 ROAD, INTO MARCKECHNU	ITO QUEEN STREET, TURN LEFT INTO DEATE STREET, INTO HARRISMITH ROAD, TURN LEFT INTO R527 PROCEED R527, TURN LEFT INTO MOMLOOT STREET QWAQWA, PROCEED ER MAMDOI STREET AND MOTEBANG STREET TAXI RANK IN QWAQWA OUTBOUND FROM MDOI STREET AND MOTEGANG STREET, INTO MAMPOI STREET, TURN RIGHT INTO R527 A STREET, INTO HARRISMITH ROAD R103, PROCEED ALONG HARRISMITH R103, INTO PORT IT, TURN RIGHT INTO LYELL STREET TAXI RANK
12.8	INBOUND: FROM LYELL ST R103 TURN LEFT ALONG CROMPT AND PROCEED / OUTBOUND: FROM OSBORNE	TINTO N3 AND PROCEED ALONG AND TUP ON ROAD BACK INTO N3 PROCEED ALON AND TURN LEFT INTO OSBORNE STREET E STREET TAXI RANK TURN LEFT INTO FIF	STREET, TURN INTO LYELL STREET, TURN INTO N11 AND INTO R103 AND PROCEED ALONG IN LEFT INTO PINETOWN OLD MAIN ROAD, TURN INTO CROMPTON ROAD AND DROP OFF G N3 INTO OLD DUTCH ROAD TURN INTO ALICE STREET TURN LEFT INTO UMNGENI ROAD FAXI RANK. ST AVENUE AND JOIN EPSOME ROAD INTO UMNGENI ROAD AND TURN RIGHT INTO D TURN RIGHT INTO N11 TURN INTO LYELL STREET TAXI RANK.
12.9	FROM LYELL ST INTO R103, PRO TURN LEFT INTO RIGHT INTO CHU OUTBOUND: FROM PINE STR LEFT INTO BOSH	CEED ALONG R103, TURN LEFT INTO N3, F BOOM STREET, LEFT INTO RETIEF STRE JRCH STREET, TURN RIGHT INTO OTTO L/ EET TAXI RANK, TURN LEFT INTO CHURCI IOFF STREET, INTO THE CIRCLE, PROCES	URG I STREET, TURN LEFT INTO LYELL STREET, ALONG LYELL STREET, TURN LEFT INTO N11, PROCEED ALONG N3, TURN RIGHT INTO CHURCH STREET, TURN RIGHT INTO EAST STREET, ET, TURN RIGHT INTO PIETERMARITZ STREET, TURN LEFT INTO BOSHOFF STREET, TURN INE, TURN LEFT INTO PIETERMARITZ STREET, TURN LEFT INTO PINE STREET TAXI RANK I STREET, TURN LEFT INTO WEST STREET, TURN RIGHT INTO VICTORIA STREET, TURN D ALONG, TURN LEFT INTO N3 FREEWAY, PROCEED ALONG N3 FREEWAY, TURN LEFT INTO CLL STREET, ALONG LYELL STREET, TURN RIGHT INTO LYELL STREET TAXI RANK
12.10	INBOUND. FROM LYELL ST ALONG N11, INT LEFT INTO RETII OUTBOUND. FROM WEENEN	D R103, PROCEED ALONG R103, TURN LEI RF STREET, TURN LEFT INTO VALLEY STR TAXI RANK IN VALLEY STREET, TURN LEF EED AND TURN RIGHT INTO R103, PROCE	I STREET, TURN LEFT INTO LYELL STREET, ALONG LYELL STREET, TURN LEFT INTO N11, FT INTO R74, PROCEED ALONG R74, TURN LEFT INTO ANDRIES PRETORIUS STREET, TURN EET TAXI RANK IN WEENEN. T INTO BOSHOFF STREET, TURN LEFT INTO ANDRIES PRETORIOUS STREET, TURN RIGHT ED INTO R103, TURN LEFT INTO N11, INTO LYELL STREET, TURN EIGHT INTO LYELL STREET
12.11	2202DH2202EN1 INBOUND. FROM LYELL ST HARDING STREE OUTBOUND. FROM ESTCOUF	0051257 - LADYSMITH TO ESTCOURT. REET TAXI RANK, TURN LEFT INTO QUEEN T, TURN LEFT INTO ESTCOURT TAXI RAN	I STREET, TURN LEFT INTO LYELL STREET, TURN LEFT INTO R103, PROCEED R103 INTO K. RA STREET, TURN LEFT INTO HARDING STREET, INTO R103, PROCEED ALONG R103, TURN ET, AND TURN RIGHT INTO LYELL STREET.

	transport           Department:           Transport           Province of KwaZu	ılu-Natal	GAZETTE LGKZNG49-2023-MAR REGION: ALL
1)	Application Number: APP0151581	2)	Gazette Number: LGKZNG49-2023-MAR
3)	Applicant: TP NTOMBELA ID NO. 7210255612085 Association: MATIMATOLO TAXI ASSOC	4) HATION	Applicant Address: P O BOX 1077 GREYTOWN 3250
5)	Existing Licence Holder: NOT APPLICAB ID NO. NOT APPLICABLE	BLE 6)	Existing Licence Holder Address: NOT APPLICABLE
7)	Type of application: NEW OPERATING L	ICENCE 8)	Operating Licence Number: NOTAVAILABLE
9)	Vehicle Type: MINIBUS	10)	1 X 15 (SEATED) + 0 (STANDING)
11)	Region: UMGUNGUNDLOVU		
12.2		JRN RIGHT TO PIETERMARITZ STREET O VIA SAME ROUTE (NO PICKING UP IN	THROUGH GREYTOWN AND JOIN R33, PASS NEW HANOVER TO TO CHURCH STREET TO RANK (KWAMDAPHUNA), OFFLOAD AND GREYTOWN).
			G, BY CHURCH STREET AND TURN LEFT TO PIETERMARITZ STREET AND LOAD PASSENGERS BACK TO RIETVLEI.
12.3	2202C72202C700054924 - ESHANE TO GREY	TOWN	
	FROM SHANE VIA D1627 AND R74, PASS WE BACK TO SHANE VIA SAME ROUTE.	ELGEGUND GARAGE TO GREYTOWN T	JRN LEFT TO SURGENT STREET OFFLOAD AND LOAD PASSENGERS
12.4	2202C72202C700054929 - ENTEMBENI TO GI		
	FROM NTEMBISWENI VIA D1327 TO R74 PAS STREET TO THE RANK OFF LOAD AND LOAI		WN TURN LEFT TO MATLAND STREET RIGHT INTO SURGENT UTE.
1			
12.5	2202C72202C700054930 - MBALANE TO GRE	EYTOWN	
12.5		I TURN TO R622 TO GREYTOWN TURN	RIGHT TO DURBAN STREET RIGHT INTO BELL STREET LEFT INTO
12.5	FROM MBALANE VIA D21 PASS GREYTOWN	I TURN TO R622 TO GREYTOWN TURN ANE VIA SAME ROUTE.	RIGHT TO DURBAN STREET RIGHT INTO BELL STREET LEFT INTO
	FROM MBALANE VIA D21 PASS GREYTOWN SURGE3NT STREET LOAD BACK TO MBALA 2202C72207KA00054926 - MATIMATOLO TO FROM MATIMATOLO VIA D1627, TURN LEFT	TURN TO R622 TO GREYTOWN TURN NE VIA SAME ROUTE. DURBAN TO R74, PASS WELGEGUND GARAGE	RIGHT TO DURBAN STREET RIGHT INTO BELL STREET LEFT INTO THROUGH GREYTOWN, JOIN R33, PASS NEW HANOVER, PASS REA STREET AND LOAD BACK TO MATIMATOLO USING THE SAME
	FROM MBALANE VIA D21 PASS GREYTOWN SURGE3NT STREET LOAD BACK TO MBALA 2202C72207KA00054926 - MATIMATOLO TO FROM MATIMATOLO VIA D1627, TURN LEFT PIETERMARITZBURG, JOIN N3 AGAIN TO D	I TURN TO R622 TO GREYTOWN TURN I NE VIA SAME ROUTE. DURBAN TO R74, PASS WELGEGUND GARAGE JRBAN, OFFLOAD PASSENGERS TO BE	THROUGH GREYTOWN, JOIN R33, PASS NEW HANOVER, PASS

		<b>transport</b> Department: Transport Province of KwaZulu-Natal		<b>GAZETTE</b> LGKZNG49-2023-MAR REGION: ALL
1)	Application Nun	nber: APP0151587	2)	Gazette Number: LGKZNG49-2023-MAR
3)	Applicant: N PH ID NO. 8512245 Association: MA		4)	Applicant Address: P O BOX 71 GREYTOWN 3250
5)	Existing Licence ID NO. NOT APP	e Holder: NOT APPLICABLE PLICABLE	6)	Existing Licence Holder Address: NOT APPLICABLE
7)	Type of applicat	ion: NEW OPERATING LICENCE	8)	Operating Licence Number: NOTAVAILABLE
9)	Vehicle Type: M	INIBUS	10)	1 X 15 (SEATED) + 0 (STANDING)
11)	Region: UMGUN	IGUNDLOVU		
12.2	PIETERMARITZE LOAD PASSENG 2202C72100H310 FROM RIET VLE	BURG, CHURCH STREET, TURN RIGHT TO PIETERM IERS BACK TO MATIMATOLO VIA SAME ROUTE (NG 2054928 - RIETVLEI TO PIETERMARITZBURG I TAXI RANK VIA R74, PASS HOWICK TO N3 TO PIE	MARITZ STREET TO D PICKING UP IN G TERMARITZBURG	BY CHURCH STREET AND TURN LEFT TO PIETERMARITZ STREET
12.3		CHURCH STREET TO KWAMDAPHUNA RANK WHEF 0054924 - ESHANE TO GREYTOWN	RE WE OFFLOAD A	ND LOAD PASSENGERS BACK TO RIETVLEI.
		IA D1627 AND R74, PASS WELGEGUND GARAGE TO E VIA SAME ROUTE.	O GREYTOWN TUP	IN LEFT TO SURGENT STREET OFFLOAD AND LOAD PASSENGERS
12.4	2202C72202C700054929 - ENTEMBENI TO GREYTOWN FROM NTEMBISWENI VIA D1327 TO R74 PASS WELGEGUND GARAGE TO GREYTOWN TURN LEFT TO MATLAND STREET RIGHT INTO SURGENT STREET TO THE RANK OFF LOAD AND LOAD BACK TO MATIMATOLO VIA SAME ROUTE.			
12.5	FROM MBALANE	2054930 - MBALANE TO GREYTOWN E VIA D21 PASS GREYTOWN TURN TO R622 TO GR REET LOAD BACK TO MBALANE VIA SAME ROUTE.	EYTOWN TURN RI	GHT TO DURBAN STREET RIGHT INTO BELL STREET LEFT INTO
12.6	FROM MATIMAT			IROUGH GREYTOWN, JOIN R33, PASS NEW HANOVER, PASS EA STREET AND LOAD BACK TO MATIMATOLO USING THE SAME
12.7	FROM SHANE V	0054927 - ESHANE TO KRANSKOP IA D1627 PASS AHRENS TURN RIGHT TO R74, TUR ACK TO MATIMATOLO VIA SAME ROUTE.	N LEFT TO KRANS	KOP , TURN LEFT TO THE RANK OFFLOAD AND LOAD

	transport Department: Transport		GAZETTE LGKZNG49-2023-MAR
	Province of KwaZulu-Natal		REGION: ALL
1)	Application Number: APP0151591	2)	Gazette Number: LGKZNG49-2023-MAR
3)	Applicant: PA NTOMBELA ID NO. 5312135505083 Association: KLIPRIVER TAXI ASSOCIATION	4)	Applicant Address: P O BOX 3599 LADYSMITH KWAZULU-NATAL
5)	Existing Licence Holder: NOT APPLICABLE ID NO. NOT APPLICABLE	6)	3370 Existing Licence Holder Address: NOT APPLICABLE
7) 9) 11)	Type of application: NEW OPERATING LICENCE Vehicle Type: MINIBUS Region: UTHUKELA	8) 10)	<b>Operating Licence Number:</b> NOTAVAILABLE 1 X 15 (SEATED) + 0 (STANDING)
12.1	21008F21001910051115 - LADYSMITH TO BERGVILLE INBOUND: FROM LYELL STREET TAXI RANK, TURN LEFT INTO LYELL STREET, AL PROCEED ALONG R616, TURN LEFT INTO R74, TURN LEFT INTO KING STREET, ALONG WEST STREET, TURN LEFT INTO APPROVED TAXI RA INTO HIGH STREET, TURN RIGHT INTO SHAWATT STREET, TURN RIGH R74, TURN RIGHT INTO R616, PROCEED ALONG R616, TURN LEFT INT STREET TAXI RANK	SWAY STREET, NK IN BERGVI IT INTO SOUTH	TURN RIGHT INTO SOUTH STREET, TURN LEFT INTO WEST LLE OUTBOUND: FROM APPROVED TAXI RANK IN BERGVILLE, I STREET, TURN LEFT INTO KINGSWAY STREET, TURN RIGHT INTO
12.2	2100BF2100F510051118 - LADYSMITH TO NEWCASTLE.		
	INBOUND.		
	FROM LYELL STREET TAXI RANK TURN LEFT INTO QUEEN STREET, TU ROAD TURN INTO NEWCASTLE ROAD INTO N11 AND PROCEED ALONG KIRKLAND STREET TURN RIGHT INTO NEWCASTLE RANK INTO TERM	G NEWCASTLE	
	OUTBOUND.		
	FROM NEWCASTLE TAXI RANK IN TERMINUS STREET AND TURN LEFT NEWCASTLE ROAD N11. PROCEED ALONG NEWCASTLE ROAD N11 TU AND DROP AND TURN RIGHT INTO ALFRED STREET AND TURN LEFT I	JRN RIGHT INT	O THOMPSON ROAD ALONG THOMPSON ROAD INTO ILLING ROAD
12.3	2100BF2202C710051117 - LADYSMITH TO GREYTOWN.		
	INBOUND. FROM LYELL STREET TAXI RANK TURN LEFT INTO QUEEN STREET, TU INTO R103 AND TURN LEFT INTO R74 INTO MUDEN ROAD AND TURN F		
	OUTBOUND.		
	FROM UMHLANGENI TAXI RANK TURN RIGHT INTO BELL STREET, TUF INTO R74 TURN RIGHT INTO R103 PROCEED ALONG R103 AND TURN I RANK.		
12.4	2100BF2202DH00051113 - LADYSMITH TO HARRISMITH.		
	INBOUND.		
	LADYSMITH/EMNAMBITHI TO HARRISMITH FROM LYELL STREET TAXI RANK, TURN LEFT INTO QUEEN STREET, T LYELL STREET TAXI RANK, TURN LEFT INTO QUEEN STREET, TURN LI INTO PORT ROAD, INTO HARRISMITH ROAD R103, PROCEED ALONG H RANK IN MARCLEECHNIA STREET.	EFT INTO LYEL	L STREET, TURN RIGHT INTO KING STREET, ALONG KING STREET,
	OUTBOUND.		
	FROM HARRISMITH TAXI RANK IN MARCHECHNIA STREET CORNER, G HARRISMITH ROAD R103, INTO PORT ROAD, INTO KING STREET, ALOI		
12.5	2100BF2202EV10051116 - LADYSMITH/EMNAMBITHI TO WINTERTON FROM LYELL STREET TAXI RANK TURN LEFT INTO QUEEN STREET, TI TURN RIGHT INTO R616 PROCEED ALONG R616 TURN LEFT INTO WIN INTO WINTERTON TAXI RANK.		
	OUTBOUND: FROM WINTERTON TAXI RANK TURN LEFT INTO R74, TURN RIGHT INT TURN LEFT INTO N11 AND PROCEED ALONG N11 AND TURN INTO LYE		
12.6	2100BF2207BP10051119 - LADYSMITH TO DUNDEE.		
	INBOUND.		
	FROM LYELL STREET TAXI RANK TURN LEFT INTO QUEEN STREET, TU ROAD N11 PROCEED ALONG NEWCASTLE ROAD N11 AND TURN RIGH AND TURN RIGHT INTO R68 KARILANDMAN STREET, TURN LEFT INTO SMITH STREET AND TURN LEFT INTO DUNDEE TAXI RANK.	IT INTO R602 R	OAD ELANDSLAAGTE ALONG R602 ROAD TURN RIGHT INTO R614
	OUTBOUND.		
	FROM DUNDEE TAXI RANK TURN RIGHT INTO SMITH STREET, TURN IN R68 TURN RIGHT INTO KARILANDMAN STREET R68 TURN LEFT INTO F NEWCASTLE ROAD N11 AND PROCEED ALONG NEWCASTLE ROAD N1 ILLING ROAD AND DROP OFF AND TURN RIGHT INTO ALFRED STREET INTO LYELL TAXI RANK.	R614 AND PRO	CEED ALONG R614 TURN LEFT INTO R602. TURN LEFT INTO NTO THOMPSON ROAD. FROM THOMPSON ROAD TURN INTO

		transport	GAZETTE
02		Department:	LGKZNG49-2023-MAR
		Transport	
	And	Province of KwaZulu-Natal	REGION: ALL
12.7	INBOUND FROM INTO HARRISMI ALONG MAMLOO APPROVED TAX ROAD, PROCEE	TH R103, ALONG HARRISMITH R103 ROAE DT STREET INTO PHUTHADITSHABA COR I RANK IN PHUTHADITSHABA, CORNER M D ALONG R527 ROAD, INTO MARCKECHN	INTO QUEEN STREET, TURN LEFT INTO DEATE STREET, INTO HARRISMITH ROAD, TURN LEFT D, INTO R527 PROCEED R527, TURN LEFT INTO MOMLOOT STREET QWAQWA, PROCEED NER MAMDOI STREET AND MOTEBANG STREET TAXI RANK IN QWAQWA OUTBOUND FROM IAMDOI STREET AND MOTEGANG STREET, INTO MAMPOI STREET, TURN RIGHT INTO R527 IA STREET, INTO HARRISMITH ROAD R103, PROCEED ALONG HARRISMITH R103, INTO PORT IET, TURN RIGHT INTO LYELL STREET TAXI RANK
12.8		0051120 - LADYSMITH TO DURBAN	
	R103 TURN LEFT ALONG CROMPT	INTO N3 AND PROCEED ALONG AND TU	N STREET, TURN INTO LYELL STREET, TURN INTO N11 AND INTO R103 AND PROCEED ALONG IRN LEFT INTO PINETOWN OLD MAIN ROAD, TURN INTO CROMPTON ROAD AND DROP OFF NG N3 INTO OLD DUTCH ROAD TURN INTO ALICE STREET TURN LEFT INTO UMNGENI ROAD 'TAXI RANK.
			RST AVENUE AND JOIN EPSOME ROAD INTO UMNGENI ROAD AND TURN RIGHT INTO ND TURN RIGHT INTO N11 TURN INTO LYELL STREET TAXI RANK.
12.9	FROM LYELL ST INTO R103, PRO TURN LEFT INTO	CEED ALONG R103, TURN LEFT INTO N3, DBOOM STREET, LEFT INTO RETIEF STR	BURG IN STREET, TURN LEFT INTO LYELL STREET, ALONG LYELL STREET, TURN LEFT INTO N11, PROCEED ALONG N3, TURN RIGHT INTO CHURCH STREET, TURN RIGHT INTO EAST STREET, EET, TURN RIGHT INTO PIETERMARITZ STREET, TURN LEFT INTO BOSHOFF STREET, TURN LANE, TURN LEFT INTO PIETERMARITZ STREET, TURN LEFT INTO PINE STREET TAXI RANK
	LEFT INTO BOSH	IOFF STREET, INTO THE CIRCLE, PROCE	CH STREET, TURN LEFT INTO WEST STREET, TURN RIGHT INTO VICTORIA STREET, TURN ED ALONG, TURN LEFT INTO N3 FREEWAY, PROCEED ALONG N3 FREEWAY, TURN LEFT INTO YELL STREET, ALONG LYELL STREET, TURN RIGHT INTO LYELL STREET TAXI RANK
12.10	2202DH2202DH0	0051110 - LADYSMITH TO WEENEN.	
	INBOUND.		
	ALONG N11, INT		EN STREET, TURN LEFT INTO LYELL STREET, ALONG LYELL STREET, TURN LEFT INTO N11, EFT INTO R74, PROCEED ALONG R74, TURN LEFT INTO ANDRIES PRETORIUS STREET, TURN REET TAXI RANK IN WEENEN.
	OUTBOUND.		
		EED AND TURN RIGHT INTO R103, PROC	FT INTO BOSHOFF STREET, TURN LEFT INTO ANDRIES PRETORIOUS STREET, TURN RIGHT EED INTO R103, TURN LEFT INTO N11, INTO LYELL STREET, TURN EIGHT INTO LYELL STREET
12.11	2202DH2202EN1	0051257 - LADYSMITH TO ESTCOURT.	
	INBOUND.		
		REET TAXI RANK, TURN LEFT INTO QUEE ET, TURN LEFT INTO ESTCOURT TAXI RAI	EN STREET, TURN LEFT INTO LYELL STREET, TURN LEFT INTO R103, PROCEED R103 INTO NK.
	OUTBOUND.		
			DRA STREET, TURN LEFT INTO HARDING STREET, INTO R103, PROCEED ALONG R103, TURN SET, AND TURN RIGHT INTO LYELL STREET.

This gazette is also available free online at www.gpwonline.co.za

		<b>transport</b> Department: Transport Province of KwaZulu-Natal		GAZETTE LGKZNG49-2023-MAR REGION: ALL
1)	Application Nun	nber: APP0151594	2)	Gazette Number: LGKZNG49-2023-MAR
3)	Applicant: KI XA ID NO. 82021560 Association: NC	003083	4)	Applicant Address: P O BOX 88624 IMPENDLE 3227
5)	Existing Licence ID NO. NOT APF	e Holder: NOT APPLICABLE LICABLE	6)	Existing Licence Holder Address: NOT APPLICABLE
7)	Type of applicat	ion: NEW OPERATING LICENCE	8)	Operating Licence Number: NOTAVAILABLE
9)	Vehicle Type: M	INIBUS	10)	1 X 15 (SEATED) + 0 (STANDING)
11)	Region: UMGUN	IGUNDLOVU		
12.1	KZPRERC2904438 - SCHOLARS AND THEIR PERSONAL EFFECTS: 1717 LALELA ROAD, GOMANE LOCATION TO MATOMELA HIGH SCHOOL START FROM 1717 LALELA ROAD, GOMANE LOCATION PICK UP ZIBUSISI MLOTSHWA AND SAMKELO MOLEFE, NKANYISO NDLOVU HOUSE NO.513 AND PROCEED TO HOUSE NO.10140 PICK UP AMANDA NDLOVU AND PROCEED TO D224 ROAD HOUSE NO.10136 PICK UP WANDILE GORDEN AND PROCEED TO PICK UP SAMKELO MALIFE AND YMAKELA ZUMA AND MOVE TO H LOCATION PICK UP SISANDA NXELE, THEN TURN BACK TO PICK UP NOMCEBO NDLELA HOUSE NO.10819 AND PICK UP NOLWAZI AND SIPHOKAZI DUMA HOUSE NO.10524 FROM P116 ROAD AND GO STRAIGHT TO SITHUNJWANA AND MATOMELA HIGH SCHOOL (D14) TO DROP ALL LEARNERS.			

		transport		GAZETTE
- 9		Department:		LGKZNG49-2023-MAR
5		Transport <b>Province of KwaZulu-Natal</b>		REGION: ALL
1)	Application Nur	nber: APP0151595	2)	Gazette Number: LGKZNG49-2023-MAR
3)	Applicant: FR M ID NO. 5701190 Association: KL		4)	Applicant Address: PO BOX 343 LADYSMITH KWAZULU-NATAL
5)	Existing Licenc ID NO. NOT APP	e Holder: NOT APPLICABLE PLICABLE	6)	3370 Existing Licence Holder Address: NOT APPLICABLE
7)	Type of applica	tion: NEW OPERATING LICENCE	8)	Operating Licence Number: LGKZN0303001171
9)	Vehicle Type: N	IINIBUS	10)	1 X 15 (SEATED) + 0 (STANDING)
11)	Region: UTHUK	ELA		
12.1	2202DF2100BF0	0051108 - WATERSMEET TO LADYSMITH / LYELL STREET	TAXI RANK	
	INBOUND.			
	WATERSMEET I ROAD, ALONG H	ROAD, TO PEACE TOWN, OFF LOAD PASSENGERS AND PF HARRISMITH ROAD, TURN LEFT INTO PORT ROAD, ALONG	ROCEED W	THINI LOAD, GCABHANE LOAD, GCIZELA LOAD, PROCEED WITH ITH WATERSMEET ROAD, TURN LEFT INTO R103 HARRISMITH AD TURN LEFT INTO KEATE STREET, PROCEED INTO ALEXANDRA YELL STREET, TURN LEFT INTO LYELL STREET TAXI RANK.
	OR.			
	FROM HARRISI STREET TAXI R		N LEFT LY	'ELL STREET, ALONG LYELL STREET, TURN RIGHT INTO LYELL
	OUTBOUND.			
	FROM LYELL STREET TAXI RANK, TURN LEFT INTO QUEEN STREET, LEFT INTO LYELL STREET, ALONG LYELL STREET, TURN RIGHT INTO I STREET, INTO PORT ROAD, INTO HARRISMITH ROAD, INTO R103, TURN RIGHT INTO WATERSMEET ROAD, PROCEED TO PEACETOWN LOA PROCEED INTO WATERSMEET ROAD INTO GCIZELA OFF LOAD AND LOAD INTO GCABHANE OFF LOAD AND LOAD, TO HLATHINI OFFLOAD			WATERSMEET ROAD, PROCEED TO PEACETOWN LOAD,
	OR.			
	ROAD INTO HAP	RRISMITH ROAD, INTO R103, TURN RIGHT WATERSMEET F	ROAD, PRC	STREET, TURN LEFT INTO KEAT STREET, TURN RIGHT INTO PORT CEED TO PEACE TOWN, LOAD PASSENGERS, PROCEED INTO ABHANE OFF LOAD AND LOAD PASSENGERS TO HLATHINI OFF
12.2	2202DH2202DH0	00051141 - CONDITIONS/RESTRICTIONS		
	PASSENGERS N	AAY BE PICKED UP AND/OR SET DOWN ONLY AT DESIGNA	TED TAXI	RANK OR TAXI STOP, WHICH SHALL EXCLUDE BUS STOPS.
		ND TRIP TO DURBAN, NEWCASTLE, DUNDEE, COLENSO, G IAL OF KLIPRIVER UNTIL REACHING THE DESTINATION RA		I NO PASSENGERS MAY BE PICKED UP ENROUTE FROM LEAVING
	ON THE RETUR	N TRIP TO KKLIPRIVER, NO PASSENGERS MAY BE SET DO	OWN UNTIL	. REACHING THE MAGISTERIAL DISTRICT OF KLIPRIVER.
	ENTRY OR RAN TO THE BOARD	KING ON PRIVATE PROPERTY IS NOT PERMITTED WITHOU BEFORE ISSUE OPERATING LICENCE.	UT PERMIS	SSION OF THE LANDLORD, A COPY OF WHICH MUST BE SUPPLIED
		, THE PICKING UP OR SETTING DOWN OF PASSENGERS C		COMMON ROUTE, AS CONTEMPLATED BY SECTION 88 (2) (B) OF OUTE IS NOT PERMITTED. A COPY OF SUCH AGREEMENT MUST
		ETHER ON -STREET OR OFF-STREET, ONLY THE TAXIS TH. VEHICLES MUST HOLD ELSEWHERE AT DESIGNATED HOL		E ACCOMMODATED IN THE DEMARCATED AREA MAY OCCUPY THE AS.
	RANK PERMITS TOWNS AND CI		SPECT OF	ALL RANKS IN MUNICIPAL ARREARS, IN PARTICULAR MAJOR
	GOOD FAITH AN CONFLICT DUE	ND THAT SUCH ROUTE WILL BE INVALID SHOULD IT TRANS	SPIRE THA	ONDITION THAT IT HAS BEEN APPROVED AND ALLOCATED IN T THE ROUTE OR PORTION THEREOF WILL, OR HAS CAUSED NFORMATION SUPPLIED TO THE BOARD OR AS A RESULT OF AN E BOARD FOR CORRECTION.
	THE VEHICLE M	IUST BE COVERED BY MOTOR VEHICLE INSURANCE AS W	ELL AS PE	RSONAL LIABILITY INSURANCE.

		<b>transport</b> Department: Transport Province of KwaZulu-Natal		GAZETTE LGKZNG49-2023-MAR REGION: ALL
1)	Application Nun	nber: APP0151607	2)	Gazette Number: LGKZNG49-2023-MAR
3)	ID NO. 60101907	USA SYLVIA NGWENYA 776081 IPRIVER TAXI ASSOCIATION	4)	Applicant Address: P.O BOX 2413 LADYSMITH 3370
5)	Existing Licence ID NO. NOT APF	e Holder: NOT APPLICABLE LICABLE	6)	Existing Licence Holder Address: NOT APPLICABLE
7)	Type of applicat	ion: NEW OPERATING LICENCE	8)	Operating Licence Number: NOTAVAILABLE
9)	Vehicle Type: M	INIBUS	10)	1 X 15 (SEATED) + 0 (STANDING)
11)	Region: UTHUK	ELA		
	P333 ROAD, TUF ROAD, TURN LE STREET, TURN L STREET TURN L TURN RIGHT INT OUTBOUND. FROM ILLING RC TURN LEFT INTC	RIGHT INTO PIETERS ROAD, TURN LEFT TO HELPN FT INTO NEWCASTLE ROAD AND TURN LEFT INTO TH- LEFT INTO CRAWSHAW ROAD INTO LYELL STREET TU EFT INTO MURCHISON STREET OFF LOAD ALONG MU FO LYELL STREET TAXI RANK.	IEKAAR ROAD OMPSON ROA IRN LEFT INTO IRCHISON ANE FURN RIGHT IN	ET TURN RIGHT INTO MOSES MABIDA STREET, TURN LEFT INTO , DANSKRAAL LOAD AND OFFLOAD, PROCEED TO HELPMEKAAR D, ILLING ROAD LOAD AND OFF LOAD, TURN RIGHT INTO ALFRED V LYELL STREET, ALTERNATIVELY, PROCEED ALONG ALFRED D TURN LEFT INTO KING STEED AND LEFT INTO LYELL STREET AND NTO NEWCASTLE ROAD N11, TURN LEFT INTO DRIEFONTEIN ROAD, HT INTO ESIDAKENI BURFORD TAXI RANK.
12.2		0051107 - EZAKHENI E SECTION TO PIETERS INDUSTR	RIAL AREA	
	INBOUND. FROM SECTION MADIBA, TURN F OR	E SUPERMARKET, CHIEF LUTHULI STREET TURN LEF RIGHT INTO RHOLIHLANHLA ROAD, ALONG RHOLIHLAI	t into moses Nhla into pie	
		E SUPERMARKET, CHIEF ALBERT LUTHULI STREET, T D P333 ROAD, ALONG P333 ROAD, INTO PIETERS INDU		ITO MOSES MADIBA STREET, ALONG MOSES MADIBA STREET,

	<b>transport</b> Department:         Transport         Province of KwaZulu-Natal		GAZETTE LGKZNG49-2023-MAR REGION: ALL
1)	Application Number: APP0151608	2)	Gazette Number: LGKZNG49-2023-MAR
3)	Applicant: OT MABASO ID NO. 6105220690086 Association: KLIPRIVER TAXI ASSOCIATION	4)	Applicant Address: P.O BOX 4245 LADYSMITH 3370
5)	Existing Licence Holder: NOT APPLICABLE ID NO. NOT APPLICABLE	6)	Existing Licence Holder Address: NOT APPLICABLE
7)	Type of application: NEW OPERATING LICENCE	8)	Operating Licence Number: NOTAVAILABLE
9)	Vehicle Type: MINIBUS	10)	1 X 15 (SEATED) + 0 (STANDING)
11)	Region: UTHUKELA		
12.1	2202DH2202DH00052785 - ST.CHADS TO LADYSMITH/LYELL STREET TAXI RANK INBOUND: FROM ST CHADS BUS TERMINUS, ALONG ST.CHADS ROAD TURN LEFT INTO HELPMEKAAR ROAD TO DANSKRAAL LOAD AND OFFLOAD ALONG HELPMEKAAR ROAD TURN LEFT INTO NEWCASTLE ROAD ALONG NEWCASTLE ROAD TURN LEFT INTO THOMPSON ROAD, ALONG THOMPSON ROAD INTO ILLING ROAD LOAD AND OFFLOAD, ALONG ILLING ROAD TURN RIGHT INTO ALFRED STREET ALONG ALFRED STREET TURN LEFT INTO CRAWSHAW ROAD INTO LYELL STREET ALONG LYELL STREET TURN LEFT INTO LYELL STREET TAXI RANK. OUTBOUND: FROM LYELL STREET TAXI RANK, TURN LEFT INTO QUEEN STREET ALONG QUEEN STREET TURN RIGHT INTO LYELL STREET, ALONG LYELL STREET INTO CRAWSHAW ROAD INTO NEWCASTLE ROAD, ALONG NEWCASTLE ROAD TURN RIGHT INTO HELPMEKAAR ROAD ALONG HELPMEKAAR ROAD TURN RIGHT INTO ST.CHADS ROAD OFFLOAD AND LOAD INTO ST.CHADS BUS TERMINUS.		

		transport		GAZETTE
0		Department:		LGKZNG49-2023-MAR
4		Transport <b>Province of KwaZulu-Natal</b>		REGION: ALL
1)	Application Nur	nber: APP0151609	2)	Gazette Number: LGKZNG49-2023-MAR
3)	Applicant: SI G		4)	Applicant Address:
	ID NO. 9004145 Association: KL	553080 IPRIVER TAXI ASSOCIATION		P.O BOX 2372 LADYSMITH
5)	Existing Licenc	e Holder: NOT APPLICABLE	6)	3370 Existing Licence Holder Address:
5)	ID NO. NOT API		6)	NOT APPLICABLE
7)	Type of applica	tion: NEW OPERATING LICENCE	8)	Operating Licence Number: NOTAVAILABLE
7) 9)	Vehicle Type: N		8) 10)	1 X 15 (SEATED) + 0 (STANDING)
11)	Region: UTHUK		,	
12.1	FROM LYELL ST PROCEED ALON STREET, ALON INTO HIGH STR	NG R616, TURN LEFT INTO R74, TURN LEFT INTO 3 WEST STREET, TURN LEFT INTO APPROVED 1/ EET, TURN RIGHT INTO SHAWATT STREET, TURN 1T INTO R616, PROCEED ALONG R616, TURN LEF	KINGSWAY STREET, AXI RANK IN BERGVI N RIGHT INTO SOUTH	REET, TURN LEFT INTO N11, ALONG N11, TURN RIGHT INTO R616, TURN RIGHT INTO SOUTH STREET, TURN LEFT INTO WEST LE OUTBOUND: FROM APPROVED TAXI RANK IN BERGVILLE, I STREET, TURN LEFT INTO KINGSWAY STREET, TURN RIGHT INTO LEFT INTO N11, INTO LYELL STREET, TURN RIGHT INTO LYELL
12.2	2100BF2100F51	0051118 - LADYSMITH TO NEWCASTLE.		
	INBOUND.			
	ROAD TURN IN		ALONG NEWCASTLE	L STREET, TURN LEFT INTO CRAWSHAW ROAD, CRAWSHAW ROAD N11 AND TURN LEFT INTO ATTEN STREET AND TURN INTO
	OUTBOUND.			
	NEWCASTLE R	TLE TAXI RANK IN TERMINUS STREET AND TURN DAD N11. PROCEED ALONG NEWCASTLE ROAD N TURN RIGHT INTO ALFRED STREET AND TURN I	N11 TURN RIGHT INT	ID STREET, TURN RIGHT INTO ATTEN STREET, TURN RIGHT INTO O THOMPSON ROAD ALONG THOMPSON ROAD INTO ILLING ROAD AW ROAD INTO LYELL STREET TAXI RANK.
12.3	2100BF2202C71	0051117 - LADYSMITH TO GREYTOWN.		
	INBOUND.			
				L STREET, TURN LEFT INTO N11 AND PROCEED ALONG N11 AND L STREET, TURN INTO UMHLANGEINI TAXI RANK IN GREYTOWN.
	OUTBOUND.			
				IUDEN ROAD AND PROCEED ALONG MUDEN ROAD AND TURN AND PROCEED ALONG N11, TURN INTO LYELL STREET TAXI
12.4	2100BF2202DH0	0051113 - LADYSMITH TO HARRISMITH.		
	INBOUND.			
	FROM LYELL ST LYELL STREET INTO PORT ROA	TAXI RANK, TURN LEFT INTO QUEEN STREET, TU	JRN LEFT INTO LYEL	D KEATES STREET, TURN RIGHT INTO PORT ROAD, OR FROM L STREET, TURN RIGHT INTO KING STREET, ALONG KING STREET, DAD R103 INTO HARRISMITH ROAD R103, INTO HARRISMITH TAXI
	OUTBOUND.			
		NTH TAXI RANK IN MARCHECHNIA STREET CORN DAD R103, INTO PORT ROAD, INTO KING STREET		ET, INTO HARRISMITH STREET ROAD R103, PROCEED ALONG ET, TURN RIGHT INTO LYELL STREET RANK.
12.5	INBOUND. FROM LYELL ST	0051111 - LYELL STREET TO ESTCOURT REET TAXI RANK, TURN LEFT INTO QUEEN STRE ET, TURN LEFT INTO ESTCOURT TAXI RANK.	EET, TURN LEFT INTO	D LYELL STREET, TURN LEFT INTO R103, PROCEED R103 INTO
		RT TAXI RANK, TURN LEFT INTO ALEXANDRA STI INTO LYELL STREET, ALONG LYELL STREET, AN		TO HARDING STREET, INTO R103, PROCEED ALONG R103, TURN LYELL STREET TAXI RANK.
12.6	FROM LYELL ST TURN RIGHT IN INTO WINTERTO	TO R616 PROCEED ALONG R616 TURN LEFT INTO	ET, TURN LEFT INTO	LYELL STREET, TURN LEFT INTO N11 AND PROCEED ALONG N11, R616 PROCEED AND TURN LEFT INTO R74 AND TURN RIGHT
		ON TAXI RANK TURN LEFT INTO R74, TURN RIGH O N11 AND PROCEED ALONG N11 AND TURN INT		ED ALONG R600 TURN RIGHT INTO R616 TURN LEFT INTO R103 TIL THE TAXI RANK.

		transport	GAZETTE
- Gr		Department:	LGKZNG49-2023-MAR
-	And a state of the	Transport <b>Province of KwaZulu-Natal</b>	REGION: ALL
12.7	2100BF2207BP1	0051119 - LADYSMITH TO DUNDEE.	
	INBOUND.		
	ROAD N11 PRO AND TURN RIGH	CEED ALONG NEWCASTLE ROAD N11 AN	N STREET, TURN INTO LYELL STREET, TURN INTO CRAWSHAW ROAD INTO NEWCASTLE D TURN RIGHT INTO R602 ROAD ELANDSLAAGTE ALONG R602 ROAD TURN RIGHT INTO R614 N LEFT INTO VICTORIA STREET, TURN LEFT INTO SMITH STREET AND PROCEED ALONG K.
	OUTBOUND.		
	R68 TURN RIGH	IT INTO KARILANDMAN STREET R68 TURN DAD N11 AND PROCEED ALONG NEWCAS ND DROP OFF AND TURN RIGHT INTO ALF	EET, TURN INTO SMITH STREET, AND RIGHT INTO VICTORIA STREET R68. VICTORIA STREET LEFT INTO R614 AND PROCEED ALONG R614 TURN LEFT INTO R602. TURN LEFT INTO ILE ROAD N11 TURN LEFT INTO THOMPSON ROAD. FROM THOMPSON ROAD TURN INTO RED STREET PROCEED ALONG ALFRED STREET AND TURN LEFT INTO CRAWSHAW ROAD
12.8	INBOUND FROM INTO HARRISMI ALONG MAMLO APPROVED TAX ROAD, PROCEE	TH R103, ALONG HARRISMITH R103 ROAI OT STREET INTO PHUTHADITSHABA COR (I RANK IN PHUTHADITSHABA, CORNER M (J ALONG R527 ROAD, INTO MARCKECHN	NTO QUEEN STREET, TURN LEFT INTO DEATE STREET, INTO HARRISMITH ROAD, TURN LEFT , INTO R527 PROCEED R527, TURN LEFT INTO MOMLOOT STREET QWAQWA, PROCEED NER MAMDOI STREET AND MOTEBANG STREET TAXI RANK IN QWAQWA OUTBOUND FROM AMDOI STREET AND MOTEGANG STREET, INTO MAMPOI STREET, TURN RIGHT INTO R527 IA STREET, INTO HARRISMITH ROAD R103, PROCEED ALONG HARRISMITH R103, INTO PORT ET, TURN RIGHT INTO LYELL STREET TAXI RANK
12.9	2202DH21004R1 INBOUND:	0051120 - LADYSMITH TO DURBAN	
	FROM LYELL ST R103 TURN LEF ALONG CROMP AND PROCEED OUTBOUND:	T INTO N3 AND PROCEED ALONG AND TU TON ROAD BACK INTO N3 PROCEED ALO AND TURN LEFT INTO OSBORNE STREET	N STREET, TURN INTO LYELL STREET, TURN INTO N11 AND INTO R103 AND PROCEED ALONG RN LEFT INTO PINETOWN OLD MAIN ROAD, TURN INTO CROMPTON ROAD AND DROP OFF NG N3 INTO OLD DUTCH ROAD TURN INTO ALICE STREET TURN LEFT INTO UMNGENI ROAD TAXI RANK. RST AVENUE AND JOIN EPSOME ROAD INTO UMNGENI ROAD AND TURN RIGHT INTO
	LEOPOLD STRE	ET, JOIN N3 AND PROCEED ALONG	ID TURN RIGHT INTO N11 TURN INTO LYELL STREET TAXI RANK.
12.10	FROM LYELL ST INTO R103, PRO TURN LEFT INTO	CEED ALONG R103, TURN LEFT INTO N3, O BOOM STREET, LEFT INTO RETIEF STR	3URG N STREET, TURN LEFT INTO LYELL STREET, ALONG LYELL STREET, TURN LEFT INTO N11, PROCEED ALONG N3, TURN RIGHT INTO CHURCH STREET, TURN RIGHT INTO EAST STREET, EET, TURN RIGHT INTO PIETERMARITZ STREET, TURN LEFT INTO BOSHOFF STREET, TURN ANE, TURN LEFT INTO PIETERMARITZ STREET, TURN LEFT INTO PINE STREET TAXI RANK
	LEFT INTO BOS	HOFF STREET, INTO THE CIRCLE, PROCE	H STREET, TURN LEFT INTO WEST STREET, TURN RIGHT INTO VICTORIA STREET, TURN ED ALONG, TURN LEFT INTO N3 FREEWAY, PROCEED ALONG N3 FREEWAY, TURN LEFT INTO YELL STREET, ALONG LYELL STREET, TURN RIGHT INTO LYELL STREET TAXI RANK
12.11	2202DH2202DH0	00051110 - LADYSMITH TO WEENEN.	
	INBOUND.		
	ALONG N11, INT		N STREET, TURN LEFT INTO LYELL STREET, ALONG LYELL STREET, TURN LEFT INTO N11, FT INTO R74, PROCEED ALONG R74, TURN LEFT INTO ANDRIES PRETORIUS STREET, TURN REET TAXI RANK IN WEENEN.
	OUTBOUND.		
		CEED AND TURN RIGHT INTO R103, PROC	ET INTO BOSHOFF STREET, TURN LEFT INTO ANDRIES PRETORIOUS STREET, TURN RIGHT EED INTO R103, TURN LEFT INTO N11, INTO LYELL STREET, TURN EIGHT INTO LYELL STREET
12.12	2202DH2202EN	10051257 - LADYSMITH TO ESTCOURT.	
	INBOUND.		
		REET TAXI RANK, TURN LEFT INTO QUEE ET, TURN LEFT INTO ESTCOURT TAXI RA	N STREET, TURN LEFT INTO LYELL STREET, TURN LEFT INTO R103, PROCEED R103 INTO NK.
	OUTBOUND.		
			RA STREET, TURN LEFT INTO HARDING STREET, INTO R103, PROCEED ALONG R103, TURN ET, AND TURN RIGHT INTO LYELL STREET.

5		transport		GAZETTE
2		Transport Province of KwaZulu-Natal		LGKZNG49-2023-MAR REGION: ALL
	Share Share			
1) 3)	Applicant: VT N ID NO. 66032803		2) 4)	Gazette Number: LGKZNG49-2023-MAR Applicant Address: P.O BOX 3389 COLENSO 3360
5)	Existing Licenc ID NO. NOT APP	e Holder: NOT APPLICABLE PLICABLE	6)	Existing Licence Holder Address: NOT APPLICABLE
7)			8)	Operating Licence Number: NOTAVAILABLE
9) 11)	Vehicle Type: M Region: UTHUK		10)	1 X 15 (SEATED) + 0 (STANDING)
12.1	2100BF21001910 FROM LYELL ST PROCEED ALON STREET, ALONO INTO HIGH STR	0051115 - LADYSMITH TO BERGVILLE INBOUND: REET TAXI RANK, TURN LEFT INTO LYELL STREET, ALC IG R616, TURN LEFT INTO R74, TURN LEFT INTO KINGS & WEST STREET, TURN LEFT INTO APPROVED TAXI RAI EET, TURN RIGHT INTO SHAWATT STREET, TURN RIGH I INTO R616, PROCEED ALONG R616, TURN LEFT INTC	WAY STREET, NK IN BERGVI T INTO SOUTH	REET, TURN LEFT INTO N11, ALONG N11, TURN RIGHT INTO R616, TURN RIGHT INTO SOUTH STREET, TURN LEFT INTO WEST LLE OUTBOUND: FROM APPROVED TAXI RANK IN BERGVILLE, 4 STREET, TURN LEFT INTO KINGSWAY STREET, TURN RIGHT INTO LEFT INTO N11, INTO LYELL STREET, TURN RIGHT INTO LYELL
12.2	2100BF2100F51	0051118 - LADYSMITH TO NEWCASTLE.		
	ROAD TURN INT		NEWCASTLE	L STREET, TURN LEFT INTO CRAWSHAW ROAD, CRAWSHAW ROAD N11 AND TURN LEFT INTO ATTEN STREET AND TURN INTO
	OUTBOUND.			
	NEWCASTLE RO	TLE TAXI RANK IN TERMINUS STREET AND TURN LEFT JAD N11. PROCEED ALONG NEWCASTLE ROAD N11 TUI TURN RIGHT INTO ALFRED STREET AND TURN LEFT IN	RN RIGHT INT	ND STREET, TURN RIGHT INTO ATTEN STREET, TURN RIGHT INTO O THOMPSON ROAD ALONG THOMPSON ROAD INTO ILLING ROAD AW ROAD INTO LYELL STREET TAXI RANK.
12.3	2100BF2202C71	0051117 - LADYSMITH TO GREYTOWN.		
	INBOUND.			
	INTO R103 AND	REET TAXI RANK TURN LEFT INTO QUEEN STREET, TU TURN LEFT INTO R74 INTO MUDEN ROAD AND TURN R	IRN INTO LYEL IGHT INTO BE	LI STREET, TURN LEFT INTO N11 AND PROCEED ALONG N11 AND LI STREET, TURN INTO UMHLANGEINI TAXI RANK IN GREYTOWN.
	OUTBOUND.			
				IUDEN ROAD AND PROCEED ALONG MUDEN ROAD AND TURN AND PROCEED ALONG N11, TURN INTO LYELL STREET TAXI
12.4	2100BF2202DH0	0051113 - LADYSMITH TO HARRISMITH.		
	INBOUND.			
	FROM LYELL ST LYELL STREET	TAXI RANK, TURN LEFT INTO QUEEN STREET, TURN LE	FT INTO LYEL	D KEATES STREET, TURN RIGHT INTO PORT ROAD, OR FROM L STREET, TURN RIGHT INTO KING STREET, ALONG KING STREET, DAD R103 INTO HARRISMITH ROAD R103, INTO HARRISMITH TAXI
	OUTBOUND.			
	HARRISMITH RO	DAD R103, INTO PORT ROAD, INTO KING STREET, ALON		EET, INTO HARRISMITH STREET ROAD R103, PROCEED ALONG ET, TURN RIGHT INTO LYELL STREET RANK.
12.5	INBOUND. FROM LYELL ST	0051111 - LYELL STREET TO ESTCOURT REET TAXI RANK, TURN LEFT INTO QUEEN STREET, TU ET, TURN LEFT INTO ESTCOURT TAXI RANK.	JRN LEFT INT	D LYELL STREET, TURN LEFT INTO R103, PROCEED R103 INTO
		RT TAXI RANK, TURN LEFT INTO ALEXANDRA STREET, TINTO LYELL STREET, ALONG LYELL STREET, AND TUR		TO HARDING STREET, INTO R103, PROCEED ALONG R103, TURN LYELL STREET TAXI RANK.
12.6	FROM LYELL ST TURN RIGHT IN INTO WINTERTO	TO R616 PROCEED ALONG R616 TURN LEFT INTO WINT		) LYELL STREET, TURN LEFT INTO N11 AND PROCEED ALONG N11, R616 PROCEED AND TURN LEFT INTO R74 AND TURN RIGHT
		ON TAXI RANK TURN LEFT INTO R74, TURN RIGHT INTO D N11 AND PROCEED ALONG N11 AND TURN INTO LYEI		EED ALONG R600 TURN RIGHT INTO R616 TURN LEFT INTO R103 ITIL THE TAXI RANK.

		transport	GAZETTE
Sh		Department:	LGKZNG49-2023-MAR
	And the second second	Transport <b>Province of KwaZulu-Natal</b>	REGION: ALL
12.7	2100BE2207BP1	0051119 - LADYSMITH TO DUNDEE.	
	INBOUND.		
	ROAD N11 PRO AND TURN RIGH	CEED ALONG NEWCASTLE ROAD N11 AN	N STREET, TURN INTO LYELL STREET, TURN INTO CRAWSHAW ROAD INTO NEWCASTLE D TURN RIGHT INTO R602 ROAD ELANDSLAAGTE ALONG R602 ROAD TURN RIGHT INTO R614 N LEFT INTO VICTORIA STREET, TURN LEFT INTO SMITH STREET AND PROCEED ALONG K.
	OUTBOUND.		
	R68 TURN RIGH	T INTO KARILANDMAN STREET R68 TURN DAD N11 AND PROCEED ALONG NEWCAS ND DROP OFF AND TURN RIGHT INTO ALF	EET, TURN INTO SMITH STREET, AND RIGHT INTO VICTORIA STREET R68. VICTORIA STREET LEFT INTO R614 AND PROCEED ALONG R614 TURN LEFT INTO R602. TURN LEFT INTO ILE ROAD N11 TURN LEFT INTO THOMPSON ROAD. FROM THOMPSON ROAD TURN INTO RED STREET PROCEED ALONG ALFRED STREET AND TURN LEFT INTO CRAWSHAW ROAD
12.8	INBOUND FROM INTO HARRISMI ALONG MAMLO APPROVED TAX ROAD, PROCEE	TH R103, ALONG HARRISMITH R103 ROAL OT STREET INTO PHUTHADITSHABA COR (I RANK IN PHUTHADITSHABA, CORNER M D ALONG R527 ROAD, INTO MARCKECHN	NTO QUEEN STREET, TURN LEFT INTO DEATE STREET, INTO HARRISMITH ROAD, TURN LEFT , INTO R527 PROCEED R527, TURN LEFT INTO MOMLOOT STREET QWAQWA, PROCEED VER MAMDOI STREET AND MOTEBANG STREET TAXI RANK IN QWAQWA OUTBOUND FROM AMDOI STREET AND MOTEGANG STREET, INTO MAMPOI STREET, TURN RIGHT INTO R527 A STREET, INTO HARRISMITH ROAD R103, PROCEED ALONG HARRISMITH R103, INTO PORT ET, TURN RIGHT INTO LYELL STREET TAXI RANK
12.9	2202DH21004R1 INBOUND:	0051120 - LADYSMITH TO DURBAN	
	FROM LYELL ST R103 TURN LEF ALONG CROMP AND PROCEED OUTBOUND:	T INTO N3 AND PROCEED ALONG AND TU TON ROAD BACK INTO N3 PROCEED ALO AND TURN LEFT INTO OSBORNE STREET	N STREET, TURN INTO LYELL STREET, TURN INTO N11 AND INTO R103 AND PROCEED ALONG RN LEFT INTO PINETOWN OLD MAIN ROAD, TURN INTO CROMPTON ROAD AND DROP OFF NG N3 INTO OLD DUTCH ROAD TURN INTO ALICE STREET TURN LEFT INTO UMNGENI ROAD TAXI RANK. RST AVENUE AND JOIN EPSOME ROAD INTO UMNGENI ROAD AND TURN RIGHT INTO
	LEOPOLD STRE	ET, JOIN N3 AND PROCEED ALONG N3 AN	D TURN RIGHT INTO N11 TURN INTO LYELL STREET TAXI RANK.
12.10	FROM LYELL ST INTO R103, PRC TURN LEFT INTO	CEED ALONG R103, TURN LEFT INTO N3, D BOOM STREET, LEFT INTO RETIEF STR	3URG N STREET, TURN LEFT INTO LYELL STREET, ALONG LYELL STREET, TURN LEFT INTO N11, PROCEED ALONG N3, TURN RIGHT INTO CHURCH STREET, TURN RIGHT INTO EAST STREET, EET, TURN RIGHT INTO PIETERMARITZ STREET, TURN LEFT INTO BOSHOFF STREET, TURN ANE, TURN LEFT INTO PIETERMARITZ STREET, TURN LEFT INTO PINE STREET TAXI RANK
	LEFT INTO BOS	HOFF STREET, INTO THE CIRCLE, PROCE	H STREET, TURN LEFT INTO WEST STREET, TURN RIGHT INTO VICTORIA STREET, TURN ED ALONG, TURN LEFT INTO N3 FREEWAY, PROCEED ALONG N3 FREEWAY, TURN LEFT INTO YELL STREET, ALONG LYELL STREET, TURN RIGHT INTO LYELL STREET TAXI RANK
12.11	2202DH2202DH0	00051110 - LADYSMITH TO WEENEN.	
	INBOUND.		
	ALONG N11, INT		N STREET, TURN LEFT INTO LYELL STREET, ALONG LYELL STREET, TURN LEFT INTO N11, FT INTO R74, PROCEED ALONG R74, TURN LEFT INTO ANDRIES PRETORIUS STREET, TURN REET TAXI RANK IN WEENEN.
	OUTBOUND.		
		CEED AND TURN RIGHT INTO R103, PROC	ET INTO BOSHOFF STREET, TURN LEFT INTO ANDRIES PRETORIOUS STREET, TURN RIGHT EED INTO R103, TURN LEFT INTO N11, INTO LYELL STREET, TURN EIGHT INTO LYELL STREET
12.12	2202DH2202EN1	0051257 - LADYSMITH TO ESTCOURT.	
	INBOUND.		
		REET TAXI RANK, TURN LEFT INTO QUEE ET, TURN LEFT INTO ESTCOURT TAXI RA	N STREET, TURN LEFT INTO LYELL STREET, TURN LEFT INTO R103, PROCEED R103 INTO IK.
	OUTBOUND.		
			RA STREET, TURN LEFT INTO HARDING STREET, INTO R103, PROCEED ALONG R103, TURN ET, AND TURN RIGHT INTO LYELL STREET.

		<b>transport</b> Department: Transport Province of KwaZulu-Natal		GAZETTE LGKZNG49-2023-MAR REGION: ALL
1)	Application Nun	nber: APP0151615	2)	Gazette Number: LGKZNG49-2023-MAR
3)	Applicant: GS B ID NO. 56020407 Association: ZA		4)	Applicant Address: PO BOX 2082 PORT SHEPSTONE 4240
5)	Existing Licence ID NO. NOT APP	e Holder: NOT APPLICABLE LICABLE	6)	Existing Licence Holder Address: NOT APPLICABLE
7)	Type of applicat	ion: NEW OPERATING LICENCE	8)	Operating Licence Number: NOTAVAILABLE
9)	Vehicle Type: M		10)	1 X 15 (SEATED) + 0 (STANDING)
11)	Region: UGU-O	GWINI		
12.1	2100HE2100HE0	0142971 - ASSISI TO PORT SHEPSTONE		
	BOSTON DRIFT BACK.STOPPING THE FOLLOWING ESILENGENI, MF EZIMBALINI, PO LEFT ONTO ST F UMZIMKHULU RI PROCEED TOW, BACK.STOPPING THE FOLLOWING ESILENGENI, MF	ROAD CROSS UMZIMKHULU RIVER, TURN LEFT TO KOIN U § POINTS:FROM ASSISI TAXI RANK MGOLOMI TURN LEFT ( § AREAS: ASSISI, MANGQUZUKA SCHOOL, KWAMAVVINGU PONGWANE ZULU, STINI, SHESHISA, MAKHOWENI, TURN L RT SHEPSTONE, AN BACK.ALTERNATIVE: ASSISI TAXI RAI AITHS ROAD PROCEED ALONG WITH ST FAITHS ROAD TO IVER TURN RIGHT TO JOIN UMZIMKHULU SUGAR MILL RO. ARDS PORT SHEPSTONE, TURN LEFT PASS BYTE GARAGI § POINTS:FROM ASSISI TAXI RANK MGOLOMI TURN LEFT § AREAS: ASSISI, MANGQUZUKA SCHOOL, KWAMAVUNGU	JMZIMKHU ONTO ST F IZA, CHIEF LEFT MASII NK TO POF DWARDS F OWARDS F AD TOWAF E, TAJ HOT ONTO ST F IZA, CHIEF LEFT MASII	FAITHS ROAD TOWARDS PORT SHEPSTONE, TURN RIGHT ONTO LU SUGAR MILL ROAD TOWARDS PORT SHEPSTONE TAXI AN "AITHS ROAD, PICKING UP AND DROPPING OF PASSENGERS IN ROAD, MPAKAMENI, KWA MCHUNU, VUSHABA, GREENSIDE DAWANE, LOUISIANA, THANELA, EBRIDGINI, ESIBHANANENI, IT SHEPSTONE VIA MARBURGFROM ASSISI TAXI RANK, TURN "ORT SHEPSTONE, TUN RIGHT ONTO BOSTON DRIFT ACROSS RDS MARBURG, TURN LEFT ONTO N2 MAIN HARING ROAD, "EL, TURN LEFT ONTO PORT SHEPSTONE TAXI RANK AND "AITHS ROAD, PICKING UP AND DROPPING OF PASSENGERS IN ROAD, MPAKAMENI, KWA MCHUNU, VUSHABA, GREENSIDE DAWANE, LOUISIANA, THANELA, EBRIDGINI, EMSHININI, EMTHINI, EL, PORT SHEPSTONE TAXI RANK AND BACK.

		<b>transport</b> Department: Transport Province of KwaZulu-Natal		GAZETTE LGKZNG49-2023-MAR REGION: ALL
1)	Application Nun	nber: APP0151616	2)	Gazette Number: LGKZNG49-2023-MAR
3)	Applicant: GS B ID NO. 56020407 Association: ZA		4)	Applicant Address: PO BOX 2082 PORT SHEPSTONE 4240
5)	Existing Licence ID NO. NOT APP	Beholder: NOT APPLICABLE LICABLE	6)	Existing Licence Holder Address: NOT APPLICABLE
7)	Type of applicat	ion: NEW OPERATING LICENCE	8)	Operating Licence Number: NOTAVAILABLE
9)	Vehicle Type: M	INIBUS	10)	1 X 15 (SEATED) + 0 (STANDING)
11)	Region: UGU-O	GWINI		
12.1	2100HE2100HE0	0142971 - ASSISI TO PORT SHEPSTONE		
	BOSTON DRIFT BACK.STOPPINC THE FOLLOWINC ESILENGENI, MF EZIMBALINI, POL LEFT ONTO ST F UMZIMKHULU R PROCEED TOW, BACK.STOPPINC THE FOLLOWINC ESILENGENI, MF	ROAD CROSS UMZIMKHULU RIVER, TURN LEFT TO K POINTS:FROM ASSISI TAXI RANK MGOLOMI TURN L 3 AREAS: ASSISI, MANGQUZUKA SCHOOL, KWAMAYU PONGWANE ZULU, STINI, SHESHISA, MAKHOWENI, TU RT SHEPSTONE, AN BACK.ALTERNATIVE: ASSISI TAX "AITHS ROAD PROCEED ALONG WITH ST FAITHS RO VER TURN RIGHT TO JOIN UMZIMKHULU SUGAR MIL ARDS PORT SHEPSTONE, TURN LEFT PASS BYTE GA & POINTS:FROM ASSISI TAXI RANK MGOLOMI TURN L 3 AREAS: ASSISI, MANGQUZUKA SCHOOL, KWAMAYU	COIN UMZIMKHUI LEFT ONTO ST F JRN LEFT MASIE KI RANK TO POR AD TOWARDS P L. ROAD TOWAR RAGE, TAJ HOT LEFT ONTO ST F JRN LEFT MASIE JRN LEFT MASIE	AITHS ROAD TOWARDS PORT SHEPSTONE, TURN RIGHT ONTO LU SUGAR MILL ROAD TOWARDS PORT SHEPSTONE TAXI AN AITHS ROAD, PICKING UP AND DROPPING OF PASSENGERS IN ROAD, MPAKAMENI, KWA MCHUNU, VUSHABA, GREENSIDE JAWANE, LOUISIANA, THANELA, EBRIDGINI, ESIBHANANENI, IT SHEPSTONE VIA MARBURGFROM ASSISI TAXI RANK, TURN ORT SHEPSTONE, TUN RIGHT ONTO BOSTON DRIFT ACROSS IDS MARBURG, TURN LEFT ONTO N2 MAIN HARING ROAD, ELI, TURN LEFT ONTO PORT SHEPSTONE TAXI RANK AND AITHS ROAD, PICKING UP AND DROPPING OF PASSENGERS IN ROAD, MPAKAMENI, KWA MCHUNU, VUSHABA, GREENSIDE JAWANE, LOUISIANA, THANELA, EBRIDGINI, EMSHININI, EMTHINI, EL, PORT SHEPSTONE TAXI RANK AND BACK.

		<b>transport</b> Department: Transport Province of KwaZulu-Natal		GAZETTE LGKZNG49-2023-MAR REGION: ALL
1)	Application Nun	nber: APP0151617	2)	Gazette Number: LGKZNG49-2023-MAR
3)	Applicant: GS B ID NO. 56020407 Association: ZA		4)	Applicant Address: PO BOX 2082 PORT SHEPSTONE 4240
5)	Existing Licence ID NO. NOT APF	e Holder: NOT APPLICABLE PLICABLE	6)	Existing Licence Holder Address: NOT APPLICABLE
7)	Type of applicat	ion: NEW OPERATING LICENCE	8)	Operating Licence Number: NOTAVAILABLE
9)	Vehicle Type: M	INIBUS	10)	1 X 15 (SEATED) + 0 (STANDING)
11)	Region: UGU-O	GWINI		
12.1	2100HE2100HE0	0142971 - ASSISI TO PORT SHEPSTONE		
	BOSTON DRIFT BACK.STOPPINC THE FOLLOWINC ESILENGENI, MF EZIMBALINI, POL LEFT ONTO ST F UMZIMKHULU R PROCEED TOW, BACK.STOPPINC THE FOLLOWINC ESILENGENI, MF	ROAD CROSS UMZIMKHULU RIVER, TURN LEFT TO KOIN B POINTS:FROM ASSISI TAXI RANK MGOLOMI TURN LEF 5 AREAS: ASSISI, MANGQUZUKA SCHOOL, KWAMAVUNG PONGWANE ZULU, STINI, SHESHISA, MAKHOWENI, TURN RT SHEPSTONE, AN BACK.ALTERNATIVE: ASSISI TAXI R AITHS ROAD PROCEED ALONG WITH ST FAITHS ROAD IVER TURN RIGHT TO JOIN UMZIMKHULU SUGAR MILL R ARDS PORT SHEPSTONE, TURN LEFT PASS BYTE GARA B POINTS:FROM ASSISI TAXI RANK MGOLOMI TURN LEF 3 AREAS: ASSISI, MANGQUZUKA SCHOOL, KWAMAVUNG	N UMZIMKHU T ONTO ST F GUZA, CHIEF M LEFT MASII XANK TO POF TOWARDS F ROAD TOWAF GE, TAJ HOT T ONTO ST F GUZA, CHIEF N LEFT MASII	FAITHS ROAD TOWARDS PORT SHEPSTONE, TURN RIGHT ONTO LU SUGAR MILL ROAD TOWARDS PORT SHEPSTONE TAXI AN AITHS ROAD, PICKING UP AND DROPPING OF PASSENGERS IN ROAD, MPAKAMENI, KWA MCHUNU, VUSHABA, GREENSIDE DAWANE, LOUISIANA, THANELA, EBRIDGINI, ESIBHANANENI, T SHEPSTONE VIA MARBURGFROM ASSISI TAXI RANK, TURN ORT SHEPSTONE, TUN RIGHT ONTO BOSTON DRIFT ACROSS ROS MARBURG, TURN LEFT ONTO NZ MAIN HARING ROAD, TEL, TURN LEFT ONTO PORT SHEPSTONE TAXI RANK AND AITHS ROAD, PICKING UP AND DROPPING OF PASSENGERS IN ROAD, MPAKAMENI, KWA MCHUNU, VUSHABA, GREENSIDE DAWANE, LOUISIANA, THANELA, EBRIDGINI, EMSHININI, EMTHINI, EL, PORT SHEPSTONE TAXI RANK, AND BAWANE, LOUISIANA, THANELA, EBRIDGINI, EMSHININI, EMTHINI, EL, PORT SHEPSTONE TAXI RANK AND BACK.

		<b>transport</b> Department: Transport Province of KwaZulu-Natal		GAZETTE LGKZNG49-2023-MAR REGION: ALL
1)	Application Nun	nber: APP0151618	2)	Gazette Number: LGKZNG49-2023-MAR
3)	Applicant: GS B ID NO. 56020407 Association: ZA		4)	Applicant Address: PO BOX 2082 PORT SHEPSTONE 4240
5)	Existing Licence ID NO. NOT APP	• Holder: NOT APPLICABLE LICABLE	6)	Existing Licence Holder Address: NOT APPLICABLE
7)	Type of applicat	ion: NEW OPERATING LICENCE	8)	Operating Licence Number: NOTAVAILABLE
9)	Vehicle Type: M	INIBUS	10)	1 X 15 (SEATED) + 0 (STANDING)
11)	Region: UGU-O	GWINI		
12.1	FROM ASSISI TA BOSTON DRIFT BACK.STOPPINO THE FOLLOWINO ESILENGENI, MF EZIMBALINI, POI LEFT ONTO ST F UMZIMKHULU R PROCEED TOW, BACK.STOPPINO THE FOLLOWINO ESILENGENI, MF	ROAD CROSS UMZIMKHULU RIVER, TURN LEFT TO KOIN 3 POINTS:FROM ASSISI TAXI RANK MGOLOMI TURN LEF 5 AREAS: ASSISI, MANGQUZUKA SCHOOL, KWAMAVUNG YONGWANE ZULU, STINI, SHESHISA, MAKHOWENI, TURN AT SHEPSTONE, AN BACK.ALTERNATIVE: ASSISI TAXI R AITHS ROAD PROCEED ALONG WITH ST FAITHS ROAD VER TURN RIGHT TO JOIN UMZIMKHULU SUGAR MILL R RADS PORT SHEPSTONE, TURN LEFT PASS BYTE GARA § POINTS:FROM ASSISI TAXI RANK MGOLOMI TURN LEF 3 AREAS: ASSISI, MANGQUZUKA SCHOOL, KWAMAVUNG	N UMZIMKHU T ONTO ST F GUZA, CHIEF I LEFT MASII I ANK TO POF TOWARDS F OAD TOWAF GE, TAJ HOT T ONTO ST F GUZA, CHIEF I LEFT MASII	FAITHS ROAD TOWARDS PORT SHEPSTONE, TURN RIGHT ONTO LU SUGAR MILL ROAD TOWARDS PORT SHEPSTONE TAXI AN AITHS ROAD, PICKING UP AND DROPPING OF PASSENGERS IN ROAD, MPAKAMENI, KWA MCHUNU, VUSHABA, GREENSIDE DAWANE, LOUISIANA, THANELA, EBRIDGINI, ESIBHANANENI, RT SHEPSTONE VIA MARBURGFROM ASSISI TAXI RANK, TURN ORT SHEPSTONE, TUN RIGHT ONTO BOSTON DRIFT ACROSS RDS MARBURG, TURN LEFT ONTO POSTON DRIFT ACROSS RDS MARBURG, TURN LEFT ONTO POR TSHEPSTONE TAXI RANK AND AITHS ROAD, PICKING UP AND DROPPING OF PASSENGERS IN ROAD, MPAKAMENI, KWA MCHUNU, VUSHABA, GREENSIDE DAWANE, LOUISIANA, THANELA, EBRIDGINI, EMSHININI, EMTHINI, EL, PORT SHEPSTONE TAXI RANK AND BACK.

		<b>transport</b> Department: Transport Province of KwaZulu-Natal		GAZETTE LGKZNG49-2023-MAR REGION: ALL
1)	Application Nur	nber: APP0151619	2)	Gazette Number: LGKZNG49-2023-MAR
3)	Applicant: SS N ID NO. 78042353 Association: BA		4)	Applicant Address: PO BOX 360 RAMSGATE 4277
5)	Existing Licence ID NO. NOT APP	e Holder: NOT APPLICABLE PLICABLE	6)	Existing Licence Holder Address: NOT APPLICABLE
7)	Type of applicat	tion: NEW OPERATING LICENCE	8)	Operating Licence Number: NOTAVAILABLE
9)	Vehicle Type: M	IINIBUS	10)	1 X 15 (SEATED) + 0 (STANDING)
11)	Region: UGU-O	GWINI		
12.1	PORT EDWARD GCILIMA AND TO STORE D1095 G LEFT TO D1092	OWARDS MARGATE TAXI RANK PROCEED WITH GI RAVEL XOLO SERVICE GRAVEL ROAD PROCEED /	A, PORT EDWARD ( RAVEL ROAD -PEN ALONG TOWARDS FAXI RANK, TURN F	/ IZINGOLWENI TAR ROAD, TURN RIGHT PENDUKA TOWARDS IDUKA MANZAMHLOPHE GRAVEL ROAD PROCEED PASS JABULANI GDILIMA, KWAMKHIZA STORE - DROP OFF AND PICK UP TURN RIGHT - OKHUSHWINI GRAVEL ROAD - THOKOTHE ROAD - SERVICE
12.2	2206EO2206EZ0	0194263 - GCILIMA TO MARGATE GCILIMA TAXI RA	NK.	
	D203- BHOKODI TURN LEFT R61	SA, STOP AT MHLABULUNGILE SCHOOL, THANDO	KUHLE STORE/SH/	OL PICK UP DROP OFF MQADI STOPPING ZONE, TURN RIGHT AKA STORE DROP OFF AND PICK UP, PROCEED ALONG D203, RIGHT AT ALFORD AVENUE, TURN LEFT IN MARINE DRIVE, TURN
12.3	2206EO2206EZ0	0194265 - 8.GCILIMA ROUTE TO MARGATE.		
	STOPPING ZON PROCEED ALON	E TURN RIGHT D203 BHOKODISA, STOP AT MHLAB	ULUNGILE SCHOO TURN LEFT AT RA	INI MBAMBI HIGH SCHOOL PICK UP AND DROP OFF, MQADI DL, THANDOKUHLE / SHAKA STORE DROP OFF AND PICK UP, MNSGATE TURN OFF, TURN LEFT IN MARINE DRIVE, TURN RIGHT
12.4	2206EV2206EZ0	0055166 - GCILIMA TO MARGATE		
	ZONE, TURN RIG D203, TURN LEF	GHT D203 - BHODISA, STOP AT MHLABULUNGILE S	CHOOL, THANDON GATE TURN OFF,	MBAMBI HIGH SCHOOL PICK UP AND DROP OFF, MQADI STOPPING KUHLE / SHAKA STORE DROP OFF AND PICK UP PROCEED ALONG TURN RIGHT AT ALFORD AVENUE, TURN LEFT IN MARINE DRIVE,
12.5	2206EV2206EZ0	0194264 - MVUTSHINI TO MARGATE.		
	D1091 AT BANG RIGHT INTO FAS	UNI STORE PICK UP BANGUNI STORE, PROCEED 1	THEN TURN LEFT I P OFF RAMSGATE	NKUNTSHANE PICK UP AT MBHELE BUS STOP, TURN RIGHT TO NTO GRAVEL ROAD OATLANDS TOWARDS GAMALAKHE, TURN TURN LEFT WITH R620 TO MARGATE-PROCEED WITH MARINE
12.6	FROM MARGAT SOUTHBROOM, AT GCILIMA PHA	TURN RIGHT INTO BUSHY VALE NO.1 PROCEED O ATHWA HIGH SCHOOL, TURN ON THE R102MARINA KE RAMSGATE TURN OFF ON TOLL ROAD, TURN R	N GRAVEL ROAD	61 TOWARDS RAMSGATE, USE OLD RAMSGATE ROAD - ROAD AT COME OUT AT BUSHY VALE NO.3 D337 - MARINA BEACH, PICK UP D DROP OFF ZONE AT SOUTHBROOM, TURN LEFT ON THE R102 TO AVENUE, TURN LEFT IN R61 MARINE DRIVE TURN RIGHT INTO
12.7	2206EZ22067A0	0055168 - MVUSHINI TO MARGATE		
	GRAVEL ROAD INTO GRAVEL R STOP AT MBHEI	OATSLANDS - TOWARDS GAMALAKHE, TURN RIG OAD, PICK UP AND DROP OFF AT THE STAR POIN	HT INTO D1097,TU TS RANK, MVUTSH	INE DRIVE ,TURN RIGHT INTO FASCADALE ROAD TURN RIGHT INTO IRN LEFT INTO D1091 AT BUNGANI STORE PROCEED STRAIGHT IINI STOP - OFF AND PICK UP, WILTON ROAD - PROCEED LEFT IANE ROAD GRAVEL ,TURN AROUND AT MANKUTSHANE RANK
12.8	2206FG21008S1	0055171 - PORT EDWARD TO PORT SHEPSTONE		
	DRIVE - GOLDEI SEA PROCEED WITH MARINE D MCDONALDS FA INTERSECTION,	N MOON, DROP OFF IN MARINE DRIVE - UVONGO E MARINE DRIVE R61 TOWARDS SHELLY BEACH, ST RIVE, STOP AND PICK UP IN MARINE DRIVE (OLD I RM, STOP AND DROP OFF AT PORT SHEPSTONE TURN LEFT IN BAZELY ROAD, TURN LEFT IN CON	BUS STOP UVONG OP AT ABRIE SPIE DRIVE-IN), PROCEI TECHNIKON PROC NER STREET, TUR	IVE TOWARDS SHELLEY BEACH, MANABA PICK UP ON MARINE O - MARINE DRIVE PICK UP AND DROP OFF AT ST. MICHAEL-ON- S MARINE DRIVE AT PICK UP AND DROP OFF ZONE PROCEED ED WITH MARINE DRIVE-PICK UP AND DROP OFF AT OLD SEED WITH THE R61 - TURR NIGHT AT QUARRY ROAD IN RIGHT IN MCARTHUR STREET, TURN RIGHT IN DENNIS O PORT SHEPSTONE TAXI RANK SAME ROUTE BACK.
12.9	2206FG22067A0	0194261 - PORT EDWARD TO PORT SHEPSTONE		
	PICK UP AND DI DROP OFF MAR ALFORD ROAD J STOP, PROCEEI AT ST MICHAEL DONALDS FARM LEFT IN BAZLEY RYDER STREET	ROP OFF AT MUNSTER, PROCEED TO TRAFALGAR INA BEACH PROCEED TOWARDS SOUTHBROOM E AND TURN RIGHT WITH ALFORD TO REQ. PROCEE D WITH MARINE DRIVE UVONGO PICK UP AND DR S, PROCEED TO SHELLY BEACH STOP AT ABRI SP I STOP AND DROP OFF PORT SHEPSTONE TECHN ' ROAD TURN LEFT INTO CORNNER ROAD TURN R	I PICK UP AND DRO BUS STOP PICK UP ED WITH R620 MAF OP OFF UVONGO IES PICK UP AND I IKON PROCEED W IGHT IN MC ARTHU	IN LEFT TO R61 AND PROCEED WITH R61 TOWARDS MUNSTER DP OFF AND PROCEED TOWARDS SAN LAMEER PICK UP AND P AND DROP. PROCEED STRAIGHT WITH R61, TURN LEFT TO RINE DRIVE TO MANABA PICK UP AND DROP OFF AT MANABA BUS BUS STOP, PROCEED TO ST MICHAELS PICK UP AND DROP OFF DROP OFF, PROCEED WITH MARINE DRIVE TOWARDS MC ITH R61TURN RIGHT AT QUARRY ROAD INTERSECTION TURN UR STREET TURN RIGHT IN DENNIS SHEPSTONE TURN LEFT IN AME ROUTE BACK TO PORT EDWARD.(CHANGE OF STARTING

		<b>transport</b> Department: Transport Province of KwaZulu-Natal	GAZETTE LGKZNG49-2023-MAR REGION: ALL
12.10	FROM MARGATI ROAD,PROCEEL EDWARD,PICK U THE R620 TOWA	) WITH TOLL THROUGH SOUTHBHROOM IP AND DROPOFF AT SAN LAMEER,PRO	VE,PICK UP AT VILLA DEL SOL,TURN RIGHT ALFORD AVENUE 61 - TURN LEFT R61 TOLL ,PICK UP AND DROP OFF SOUTHBROOM,PROCEED ALONG R620 TOWARDS PORT ZEED ON THE R620 TOWARDS TRAFALGAR,PICK AND DROP OFF AT TRAFALGAR PROCEED ON AT MUNSTER,PROCEED ON THE R620 PICK UP AND DROP OFF AT IZINGOLWENI TURN ROUTE BACK TO MARGATE.
12.11	FROM BRAEMAN IZINGOLWENI, T ROAD- ENKOME PROCEED TO BA	URN RIGHT - GRAVEL ROAD BRAEMAR/ NI TOWARDS NZIMANDE, PROCEED ALC	TURN LEFT INTO BRAEMAR ROAD, PROCEED ALONG BRAEMAR ROAD TOWARDS NZIMANDE ROAD, ENKONENI STORE-DROP OFF AND PICK UP, PROCEED ALONG GRAVEL NIG PASS ENTABENI SCHOOL, PROCEED SOMBISI STORE, TURN LEFT D861 TO WOZA WARDS PORT EDWARD PROCEED PAST TONGASI SCHOOL, TONGASI TAXI RANK,BALUNA
12.12	FROM PORT ED BEACH, TURN L TURN RIGHT IN D0861 - WOZA R	EFT TOWARDS IZINGOLWENI, NZIMAKW "O IZINGOLWENI GRAVEL ROAD PASS JI OAD PROCEED STRAIGHT ALONG WOZ	IN ROAD ROBOTS PROCEED R61 TOLL TOWARDS MARGATE, PROCEED R61 PAST PALM E ROAD - TAR ROAD PROCEED TO THE OLD MUNSTER ROAD – MUNSTER SHOPPING CENTRE, ERICO STORE, PICK UP AND DROP OFF AT GATE STORE, TONGASI ROAD D1097,TURN RIGHT A ROAD, TURN LEFT TO PORT EDWARD TAXI RANK.
12.13	FROM MANKUTS PICK AND DROF STOP - STOP OF	OFF, MTHOMBOTHI SCHOOL STOPPING F AND PICK UP - DIP TANK, TURN OFF T	AD D1091, STOP MONDE HIGH SCHOOL PROCEED ALONG D1091 GRAVEL ROAD, DLAMINI STOP ZONE PROCEED ALONG TO LUDIMOLA CLINIC – PICK AND DROP OFF ZONE, LAMONG BIG O SERVICE ROAD NOMWEMABALA, TURN RIGHT TOWARDS SUNDUZA ROAD PROCEED IUND AT SUNDUZA TAXI RANK USE THE SAME ROUTE BACK TO MARGATE TAXI RANK AND
12.14	FROM PORT ED TURN LEFT TOV INTO IZINGOLW	ARDS IZINGOLWENI. NZIMAKWE ROAD ENI GRAVEL ROAD PASS JERICHO STOF	ZIMAKWE ROUTE. IN ROAD ROBOT, PROCEED R61 TOLL TOWARDS MARGATE , PROCEED R61 PALM BEACH, TARR ROAD, PROCEED TO MUNSTER ROAD ?MUNSTER SHOPPING CENTRE, TURN RIGHT E PICK UP AND DROP OFF AT GATE STORE, THONGASI ROAD D1097, TURN RIGHT D0861- D, TURN LEFT TO PORT EDWARD TAXI RANK.
12.15	FROM PORT ED ROAD, TURN RIG ROAD, PROCEE DROP OFF AND	GHT PENDUKA TOWARDS GCILIMA AND D PASS JABULANI STORE D1095 GRAVE PICK UP, TURN LEFT TO D1092 NKOTHA	MA ROUTE WARD TAXI RANK TOWARDS XOLO ROUTE TRIBAL AREA, PORT EDWARD/ IZINGOLWENI TARR MARGATE TAXI RANK, PROCEED WITH GRAVEL ROAD PENDUKA MANZAMHLOPHE GRAVEL L XOLO SERVICE GRAVEL ROAD, PROCEED ALONG TOWARDS GCILIMA, KWA MKHIZE STORE ? NENI, TURN AROUND AT NKOTHANENI/THUTHUKA TAXI RANK, TURN RIGHT OKHUSHWINI TAXI RANK, TURN AROUND SAME BACK.
12.16	FROM PORT ED PICK UP AND DF DROP OFF MAR	ROP OFF AT MUNSTER, PROCEED TO TH INA BEACH PROCEED TOWARDS SOUT	ROBOT, AT THE ROBOT TURN LEFT TO R61 AND PROCEED WITH R61 TOWARDS MUNSTER IAFALGAR PICK UP AND DROP OFF AND PROCEED TOWARDS SAN LAMEER PICK UP AND HBROOM BUS STOP PICK UP AND DROP OFF, PROCEED STRAIGHT WITH R61, TURN LEFT TO D, PROCEED WITH R620 TO EMOYENI TAXI RANK, SAME ROUTE BACK TO THE RANK.
12.17	STARTING POIN IZINGOLWENI, T ROAD – ENKONI PROCEED TO BI	URN RIGHT- GRAVEL ROAD BREAMER // ENI_TOWARDS NZIMAKWE, PROCEED A	RT EDWARD TURN LEFT INTO BREAMER ROAD. PROCEED ALONG BREAMER ROAD TOWARDS IZIMAKWE ROAD, ENKONENI STORE- DROP OFF AND PICK UP, PROCEED ALONG GRAVEL ONG, PASS ENTABENI SCHOOL, PROCEED SOMPISI STORE, TURN LEFT D861 TO WOZA, TOWARDS PORT EDWARD, PROCEED PASS THONGASI SCHOOL, THONGASI TAXI RANK,
12.18	FROM MANKUN STOP PICK UP A LAMONT BIG ST	ND DROP OFF, MTHOMBOTHI SCHOOL	DAD D1091, STOP MLONDE HIGH SCHOOL, PROCEED ALONG D1091 GRAVEL ROAD, DLAMINI STOPPING ZONE, PROCEED ALONG TO LUDIMALA CLINIC PICK UP AND DROP OFF ZONE, K, TURN OFF TO SERVICE ROAD NGWEMABALA, TURN TOWARDS SUNDUZA TAXI RANK. USE RETURN.
12.19	FROM WOZA NK ALONG D0861 T RIGHT INTO R61	JRN LEFT P69 DROP OFF KWAMHAMBU	IZA PICK AND DROP OFF KWANDELU, PROCEED TO MSINSINI PICK AND DROP OFF, PROCEED A, TURN RIGHT D1097, PROCEED ALONG PICK AND DROP AT THONGATHI BUS STOP, TURN DROP, THEN PROCEED TO PORT EDWARD AT THE ROBOT TURN RIGHT TO IZINGOLWENI AND
12.20	FROM PHENDUR DROP AT THOK PICK AND DROF	OTHE, PROCEED PASS OKHUSHWINI, PF TO SOUTHBROOM, TURN LEFT WITH R	CEED ALONG WITH P732 PICK AND DROP AT MANZAMHLOPHE MPCC, PROCEED PICK AND NOCEED PICK AND DROP THOLOTHE, PROCEED PICK AND DROP OFF JABULA INN, PROCEED 520 PICK UP AND DROP OFF AT PISTOL SALOON, PROCEED TO RAMSGATE BUS STOP PICK NK AND RETURN BACK USING THE SAME ROUTE.
12.21	FROM BRAEMAR MUNSTER ROAL BOTH JOIN R61, WITH R61 PICK STOP, PROCEEL	D, T JUNCTION TURN LEFT OR RIGHT TC PROCEED PICK AND DROP PASS TRAF, AND DROP, RAMSGATE NORTH OFF RAI D AND TURN RIGHT EMOYENI CENTRE T	ROAD, TURN LEFT INTO P69 PICK UP AND DROP OFF AT GATE STORE, PROCEED TO MUNSTER PICK AND DROP AT MUNSTER SHOPPING CENTER, THEN TURN LEFT INTO R61 ALGAR, SAN-LAMEER, PROCEED PICK AND DROP MARINA BEACH, SOUTHBROOM, PROCEED IP PASS ALFORD ROAD, TURN LEFT INTO R620 PICK AND DROP AT RAMSGATE NORTH BUS AXI RANK AND RETURN BACK USING THE SAME ROUTE.
12.22	FROM NKONENI DROP OFF BHAI PROCEED PICK DROP OFF SOU	/IBULA TAXI RANK, PROCEED PICK AND AND DROP TRAFALGAR, PROCEED PICI TH BROOM, TURN LEFT R620 PICK AND	CEED WITH D0861 PICK AND DROP KWANDELU, PROCEED MSINSINI TURN LEFT INTO P69 DROP AT GATE STORE, PROCEED TO MUNSTER SHOPPING CENTRE, TURN LEFT INTO R61 ( AND DROP SAN-LAMEER, PROCEED PICK AND DROP MARINA BEACH, PROCEED PICK AND DROP PISTOL SALOON, THEN PROCEED PICK AND DROP AT RAMSGATE BUS STOP, THEN ARGATE) TAXI RANK AND RETURN BACK USING THE SAME ROUTE.
12.23	FROM KWALATS MARINA BEACH	PROCEED PASS SOUTHBROOM, TURN	N LEFT INTO R61 PICK AND DROP MUNSTER, TRAFALGAR, SAN-LAMEER, PICK AND DROP LEFT INTO R620 PICK AND DROP PASS PISTOL SALOON, PROCEED PICK AND DROP PASS IGATE/EMOYENI CENTRE TAXI RANK AND RETURN BACK USING THE SAME ROUTE.



### GAZETTE LGKZNG49-2023-MAR

**REGION: ALL** 

12.24 KZPRERC2807565 - KWALATSHODA TO PORT EDWARD FROM KWALATSHODA PROCEED TO KWALATSHODA PROCEED TO KWALATSHODA ROAD, TURN RIGHT R61, PROCEED PICK AND DROP PASS MATIRSON SQUARE, PICK AND DROP ESTUARY HOTEL, PROCEED AND TURN RIGHT AT THE ROBOT TO IZINGOLWENI ROAD, PROCEED AND TURN LEFT INTO PORT EDWARD TAXI RANK AND RETURN BACK USING THE SAME ROUTE.

		<b>transport</b> Department: Transport		GAZETTE LGKZNG49-2023-MAR REGION: ALL	
	AAAAAAAAAA	Province of KwaZulu-Natal		REGION: ALL	
1) 3)	Applicant: SS N ID NO. 7804235		2) 4)	Gazette Number: LGKZNG49-2023-MAR Applicant Address: PO BOX 360 RAMSGATE 4277	
5)	Existing Licenc ID NO. NOT APF	e Holder: NOT APPLICABLE PLICABLE	6)	Existing Licence Holder Address: NOT APPLICABLE	
7)	Type of application	tion: NEW OPERATING LICENCE	8)	Operating Licence Number: NOTAVAILABLE	
9)	Vehicle Type: N	IINIBUS	10)	1 X 15 (SEATED) + 0 (STANDING)	
11)	Region: UGU-O	GWINI			
12.1	PORT EDWARD GCILIMA AND TO STORE D1095 G LEFT TO D1092	OWARDS MARGATE TAXI RANK PROCEED WIT RAVEL XOLO SERVICE GRAVEL ROAD PROCE	AREA, PORT EDWARD TH GRAVEL ROAD -PEI EED ALONG TOWARDS JKA TAXI RANK, TURN	) / IZINGOLWENI TAR ROAD, TURN RIGHT PENDUKA TOWARDS NDUKA MANZAMHLOPHE GRAVEL ROAD PROCEED PASS JABULAN S GDILIMA, KWAMKHIZA STORE - DROP OFF AND PICK UP TURN RIGHT - OKHUSHWINI GRAVEL ROAD - THOKOTHE ROAD - SERVICI	
12.2	FROM GCILIMA D203- BHOKODI TURN LEFT R61	SA, STOP AT MHLABULUNGILE SCHOOL, THAI	NI-MBAMBI HIGH SCHO NDOKUHLE STORE/SH ATE TURN OFF, TURN	DOL PICK UP DROP OFF MQADI STOPPING ZONE, TURN RIGHT IAKA STORE DROP OFF AND PICK UP, PROCEED ALONG D203, N RIGHT AT ALFORD AVENUE, TURN LEFT IN MARINE DRIVE, TURN	
12.3	2206EO2206EZ0	0194265 - 8.GCILIMA ROUTE TO MARGATE.			
	FROM GCILIMA TAXI RANK, GCILIMA ROAD, MARGATE SERVICE TURN LEFT NKAMPINI MBAMBI HIGH SCHOOL PICK UP AND DROP OFF, MQADI STOPPING ZONE TURN RIGHT D203 BHOKODISA, STOP AT MHLABULUNGILE SCHOOL, THANDOKUHLE / SHAKA STORE DROP OFF AND PICK UP, PROCEED ALONG D203, TURN LEFT AT RGI TOWARDS MARGATE, TURN LEFT AT RAMSGATE TURN OFF, TURN LEFT IN MARINE DRIVE, TURN RIGHT INTO EMOYENI TAXI RANK, AND RETURN OPPOSITE ROUTE BACK.				
12.4	2206EV2206EZ0	0055166 - GCILIMA TO MARGATE			
	ZONE, TURN RIG D203, TURN LEF	GHT D203 - BHODISA, STOP AT MHLABULUNGI	ILE SCHOOL, THANDO AMSGATE TURN OFF,	MBAMBI HIGH SCHOOL PICK UP AND DROP OFF, MQADI STOPPING KUHLE / SHAKA STORE DROP OFF AND PICK UP PROCEED ALONG TURN RIGHT AT ALFORD AVENUE, TURN LEFT IN MARINE DRIVE,	
12.5	FROM MVUTSH D1091 AT BANG RIGHT INTO FAS	UNI STORE PICK UP BANGUNI STORE, PROCE	ED THEN TURN LEFT DROP OFF RAMSGATE	ANKUNTSHANE PICK UP AT MBHELE BUS STOP, TURN RIGHT TO INTO GRAVEL ROAD OATLANDS TOWARDS GAMALAKHE, TURN E TURN LEFT WITH R620 TO MARGATE-PROCEED WITH MARINE	
12.6	FROM MARGAT SOUTHBROOM, AT GCILIMA PH	TURN RIGHT INTO BUSHY VALE NO.1 PROCE ATHWA HIGH SCHOOL, TURN ON THE R102MA KE RAMSGATE TURN OFF ON TOLL ROAD, TU	ED ON GRAVEL ROAD RINA BEACH, PICK AN	R61 TOWARDS RAMSGATE, USE OLD RAMSGATE ROAD - ROAD AT COME OUT AT BUSHY VALE NO.3 D337 - MARINA BEACH, PICK UP ID DROP OFF ZONE AT SOUTHBROOM, TURN LEFT ON THE R102 TC O AVENUE, TURN LEFT IN R61 MARINE DRIVE TURN RIGHT INTO	
12.7	2206EZ22067A0	0055168 - MVUSHINI TO MARGATE			
	GRAVEL ROAD INTO GRAVEL R STOP AT MBHE	· OATSLANDS - TOWARDS GAMALAKHE, TURN OAD, PICK UP AND DROP OFF AT THE STAR F	N RIGHT INTO D1097,TI POINTS RANK, MVUTSI	RINE DRIVE ,TURN RIGHT INTO FASCADALE ROAD TURN RIGHT INT URN LEFT INTO D1091 AT BUNGANI STORE PROCEED STRAIGHT HINI STOP - OFF AND PICK UP, WILTON ROAD - PROCEED LEFT HANE ROAD GRAVEL ,TURN AROUND AT MANKUTSHANE RANK	
12.8	2206FG21008S1	0055171 - PORT EDWARD TO PORT SHEPSTO	NE		
	DRIVE - GOLDE SEA PROCEED WITH MARINE D MCDONALDS FA	N MOON, DROP OFF IN MARINE DRIVE - UVON MARINE DRIVE R61 TOWARDS SHELLY BEACH RIVE, STOP AND PICK UP IN MARINE DRIVE (C RM, STOP AND DROP OFF AT PORT SHEPST TURN LEFT IN BAZELY ROAD, TURN LEFT IN	GO BUS STOP UVONG I, STOP AT ABRIE SPIE DLD DRIVE-IN), PROCE DNE TECHNIKON PRO CONNER STREET, TUI	RIVE TOWARDS SHELLEY BEACH, MANABA PICK UP ON MARINE GO - MARINE DRIVE PICK UP AND DROP OFF AT ST. MICHAEL-ON- ES MARINE DRIVE AT PICK UP AND DROP OFF ZONE PROCEED EED WITH MARINE DRIVE-PICK UP AND DROP OFF AT OLD CEED WITH THE R61 - TURN RIGHT AT QUARRY ROAD RN RIGHT IN MCARTHUR STREET, TURN RIGHT IN DENNIS TO PORT SHEPSTONE TAXI RANK SAME ROUTE BACK.	
12.9	2206FG22067A0	0194261 - PORT EDWARD TO PORT SHEPSTO	NE		
	PICK UP AND DI DROP OFF MAR ALFORD ROAD. STOP, PROCEE AT ST MICHAEL DONALDS FARM LEFT IN BAZLEY RYDER STREET	ROP OFF AT MUNSTER, PROCEED TO TRAFAL INA BEACH PROCEED TOWARDS SOUTHBRO AND TURN RIGHT WITH ALFORD TO R620, PR D WITH MARINE DRIVE UVONGO PICK UP AND S, PROCEED TO SHELLY BEACH STOP AT ABF I STOP AND DROP OFF PORT SHEPSTONE TE ' ROAD TURN LEFT INTO CORNNER ROAD TUI	GAR PICK UP AND DR OM BUS STOP PICK UI DCEED WITH R620 MA D DROP OFF UVONGC RI SPIES PICK UP AND CCHNIKON PROCEED V RN RIGHT IN MC ARTH	RN LEFT TO R61 AND PROCEED WITH R61 TOWARDS MUNSTER ROP OFF AND PROCEED TOWARDS SAN LAMEER PICK UP AND P AND DROP. PROCEED STRAIGHT WITH R61, TURN LEFT TO RINE DRIVE TO MANABA PICK UP AND DROP OFF AT MANABA BUS D BUS STOP, PROCEED TO ST MICHAELS PICK UP AND DROP OFF D ROP OFF, PROCEED WITH MARINE DRIVE TOWARDS MC WITH R61 TURN RIGHT AT QUARRY ROAD INTERSECTION TURN HUR STREET TURN RIGHT IN DENNIS SHEPSTONE TURN LEFT IN SAME ROUTE BACK TO PORT EDWARD.(CHANGE OF STARTING	

		transport	GAZETTE
235		Department:	
		Transport	LGKZNG49-2023-MAR
	And State	Province of KwaZulu-Natal	REGION: ALL
12.10	2206FG2206EZ0	00055162 - MARGATE TO PORT EDWARD	
	ROAD, PROCEE EDWARD, PICK THE R620 TOW	D WITH TOLL THROUGH SOUTHBHROOM,PI UP AND DROPOFF AT SAN LAMEER,PROCEE	PICK UP AT VILLA DEL SOL, TURN RIGHT ALFORD AVENUE 61 - TURN LEFT R61 TOLL CK UP AND DROP OFF SOUTHBROOM, PROCEED ALONG R620 TOWARDS PORT D ON THE R620 TOWARDS TRAFALGAR, PICK AND DROP OFF AT TRAFALGAR PROCEED ON MUNSTER, PROCEED ON THE R620 PICK UP AND DROP OFF AT IZINGOLWENI TURN JTE BACK TO MARGATE.
12.11	2206FG2206FK0	00055163 - 2. PORT EDWARD /IZINGOLWENI/	BRAEMER/MARGATE ROUTE.
	IZINGOLWENI, 1 ROAD- ENKOME PROCEED TO B	FURN RIGHT - GRAVEL ROAD BRAEMAR/ NZI ENI TOWARDS NZIMANDE, PROCEED ALONG	AN LEFT INTO BRAEMAR ROAD, PROCEED ALONG BRAEMAR ROAD TOWARDS MANDE ROAD, ENKONENI STORE-DROP OFF AND PICK UP, PROCEED ALONG GRAVEL I PASS ENTABENI SCHOOL, PROCEED SOMBISI STORE, TURN LEFT D861 TO WOZA RDS PORT EDWARD PROCEED PAST TONGASI SCHOOL, TONGASI TAXI RANK,BALUNA FAME ROUTE BACK.
12.12	FROM PORT ED BEACH, TURN L TURN RIGHT IN D0861 - WOZA F	EFT TOWARDS IZINGOLWENI, NZIMAKWE R TO IZINGOLWENI GRAVEL ROAD PASS JERI ROAD PROCEED STRAIGHT ALONG WOZA R	ROAD ROBOTS PROCEED R61 TOLL TOWARDS MARGATE, PROCEED R61 PAST PALM OAD - TAR ROAD PROCEED TO THE OLD MUNSTER ROAD – MUNSTER SHOPPING CENTRE, CO STORE, PICK UP AND DROP OFF AT GATE STORE, TONGASI ROAD D1097,TURN RIGHT DAD, TURN LEFT TO PORT EDWARD TAXI RANK.
12.13		0055170 - 8. LAMONT ROUTE - MARGATE.	
	PICK AND DROI STOP - STOP O STRAIGHT WITH RETURN.	POFF,MTHOMBOTHI SCHOOL STOPPING ZC FF AND PICK UP - DIP TANK, TURN OFF TO S I DINGSTONE GRAVEL ROAD, TURN AROUN	21091, STOP MONDE HIGH SCHOOL PROCEED ALONG D1091 GRAVEL ROAD, DLAMINI STOP NE PROCEED ALONG TO LUDIMOLA CLINIC – PICK AND DROP OFF ZONE, LAMONG BIG ERVICE ROAD NOMWEMABALA, TURN RIGHT TOWARDS SUNDUZA ROAD PROCEED D AT SUNDUZA TAXI RANK USE THE SAME ROUTE BACK TO MARGATE TAXI RANK AND
12.14		00194259 - PORT EDWARD TO WOZA / NZIM	
	TURN LEFT TOV	WARDS IZINGOLWENI. NZIMAKWE ROADT	YOAD ROBOT, PROCEED R61 TOLL TOWARDS MARGATE, PROCEED R61 PALM BEACH, ARR ROAD, PROCEED TO MUNSTER ROAD ?MUNSTER SHOPPING CENTRE, TURN RIGHT ICK UP AND DROP OFF AT GATE STORE, THONGASI ROAD D1097, TURN RIGHT D0861- FURN LEFT TO PORT EDWARD TAXI RANK.
12.15		00194260 - PORT EDWARD - XOLO/ GCILIMA	
	ROAD, TURN RI ROAD, PROCEE DROP OFF AND	GHT PENDUKA TOWARDS GCILIMA AND MA D PASS JABULANI STORE D1095 GRAVEL X	RD TAXI RANK TOWARDS XOLO ROUTE TRIBAL AREA, PORT EDWARDI /ZINGOLWENI TARR RGATE TAXI RANK, PROCEED WITH GRAVEL ROAD PENDUKA MANZAMHLOPHE GRAVEL DLO SERVICE GRAVEL ROAD, PROCEED ALONG TOWARDS GCILIMA, KWA MKHIZE STORE ? NI, TURN AROUND AT NKOTHANENI/THUTHUKA TAXI RANK, TURN RIGHT OKHUSHWINI KI RANK, TURN AROUND SAME BACK.
12.16	220BGG2206EZ	00194262 - PORT EDWARD TO MARGATE.	
	PICK UP AND D DROP OFF MAF	ROP OFF AT MUNSTER, PROCEED TO TRAF. RINA BEACH PROCEED TOWARDS SOUTHBE	30T, AT THE ROBOT TURN LEFT TO R61 AND PROCEED WITH R61 TOWARDS MUNSTER ALGAR PICK UP AND DROP OFF AND PROCEED TOWARDS SAN LAMEER PICK UP AND 30OM BUS STOP PICK UP AND DROP OFF, PROCEED STRAIGHT WITH R61, TURN LEFT TO ROCEED WITH R620 TO EMOYENI TAXI RANK, SAME ROUTE BACK TO THE RANK.
12.17	220BGG2206FG	00194258 - PORT EDWARD / BRAEMAR/IZING	OLWENI/ MARGATE ROUTE
	IZINGOLWENI, 1 ROAD – ENKON PROCEED TO B	FURN RIGHT- GRAVEL ROAD BREAMER /NZI ENI TOWARDS NZIMAKWE, PROCEED ALON	EDWARD TURN LEFT INTO BREAMER ROAD. PROCEED ALONG BREAMER ROAD TOWARDS MAKWE ROAD, ENKONENI STORE- DROP OFF AND PICK UP, PROCEED ALONG GRAVEL IG, PASS ENTABENI SCHOOL, PROCEED SOMPISI STORE, TURN LEFT D861 TO WOZA, MARDS PORT EDWARD, PROCEED PASS THONGASI SCHOOL, THONGASI TAXI RANK, KI RANK, SAME ROUTINE BACK.
12.18	220BGY2206EZ	00194266LAMONT ROUTE- MARGATE .	
	STOP PICK UP / LAMONT BIG ST	AND DROP OFF, MTHOMBOTHI SCHOOL STO	D1091, STOP MLONDE HIGH SCHOOL, PROCEED ALONG D1091 GRAVEL ROAD, DLAMINI PPING ZONE, PROCEED ALONG TO LUDIMALA CLINIC PICK UP AND DROP OFF ZONE, URN OFF TO SERVICE ROAD NGWEMABALA, TURN TOWARDS SUNDUZA TAXI RANK. USE 'URN.
12.19	FROM WOZA NI ALONG D0861 T RIGHT INTO R6	URN LEFT P69 DROP OFF KWAMHAMBULA,	PICK AND DROP OFF KWANDELU, PROCEED TO MSINSINI PICK AND DROP OFF, PROCEED TURN RIGHT D1097, PROCEED ALONG PICK AND DROP AT THONGATHI BUS STOP, TURN PP, THEN PROCEED TO PORT EDWARD AT THE ROBOT TURN RIGHT TO IZINGOLWENI AND
12.20	FROM PHENDU DROP AT THOK PICK AND DROP	OTHE, PROCEED PASS OKHUSHWINI, PROC P TO SOUTHBROOM, TURN LEFT WITH R620	D ALONG WITH P732 PICK AND DROP AT MANZAMHLOPHE MPCC, PROCEED PICK AND EED PICK AND DROP THOLOTHE, PROCEED PICK AND DROP OFF JABULA INN, PROCEED PICK UP AND DROP OFF AT PISTOL SALOON, PROCEED TO RAMSGATE BUS STOP PICK AND RETURN BACK USING THE SAME ROUTE.
12.21	FROM BRAEMA MUNSTER ROA BOTH JOIN R61 WITH R61 PICK STOP, PROCEE	D, T JUNCTION TURN LEFT OR RIGHT TO MU , PROCEED PICK AND DROP PASS TRAFALG AND DROP, RAMSGATE NORTH OFF RAMP I D AND TURN RIGHT EMOYENI CENTRE TAX	AD, TURN LEFT INTO P69 PICK UP AND DROP OFF AT GATE STORE, PROCEED TO INSTER PICK AND DROP AT MUNSTER SHOPPING CENTER, THEN TURN LEFT INTO R61 IAR, SAN-LAMEER, PROCEED PICK AND DROP MARINA BEACH, SOUTHBROOM, PROCEED PASS ALFORD ROAD, TURN LEFT INTO R620 PICK AND DROP AT RAMSGATE NORTH BUS RANK AND RETURN BACK USING THE SAME ROUTE.
12.22	FROM NKONEN DROP OFF BHA PROCEED PICK DROP OFF SOU	MBULA TAXI RANK, PROCEED PICK AND DR AND DROP TRAFALGAR, PROCEED PICK AN NH BROOM, TURN LEFT R620 PICK AND DRO	ED WITH D0861 PICK AND DROP KWANDELU, PROCEED MSINSINI TURN LEFT INTO P69 OP AT GATE STORE, PROCEED TO MUNSTER SHOPPING CENTRE, TURN LEFT INTO R61 ID DROP SAN-LAMEER, PROCEED PICK AND DROP MARINA BEACH, PROCEED PICK AND PP PISTOL SALOON, THEN PROCEED PICK AND DROP AT RAMSGATE BUS STOP, THEN GATE) TAXI RANK AND RETURN BACK USING THE SAME ROUTE.
12.23	FROM KWALAT	I, PROCEED PASS SOUTHBROOM, TURN LEF	EFT INTO R61 PICK AND DROP MUNSTER, TRAFALGAR, SAN-LAMEER, PICK AND DROP T INTO R620 PICK AND DROP PASS PISTOL SALOON, PROCEED PICK AND DROP PASS TE/EMOYENI CENTRE TAXI RANK AND RETURN BACK USING THE SAME ROUTE.





**REGION: ALL** 

KZPRERC2807565 - KWALATSHODA TO PORT EDWARD FROM KWALATSHODA PROCEED TO KWALATSHODA PROCEED TO KWALATSHODA ROAD, TURN RIGHT R61, PROCEED PICK AND DROP PASS MATIRSON SQUARE, PICK AND DROP ESTUARY HOTEL, PROCEED AND TURN RIGHT AT THE ROBOT TO IZINGOLWENI ROAD, PROCEED AND TURN LEFT INTO PORT EDWARD TAXI RANK AND RETURN BACK USING THE SAME ROUTE.

		<b>transport</b> Department: Transport Province of KwaZulu-Natal		GAZETTE LGKZNG49-2023-MAR REGION: ALL	
1)	Application Nur	nber: APP0151623	2)	Gazette Number: LGKZNG49-2023-MAR	
3)	Applicant: MC S ID NO. 8210125 Association: BA		4)	<b>Applicant Address:</b> P.O BOX 578 MUNSTER 4278	
5)	Existing Licenc ID NO. NOT APP	e Holder: NOT APPLICABLE <sup>2</sup> LICABLE	6)	Existing Licence Holder Address: NOT APPLICABLE	
7)	Type of application	tion: NEW OPERATING LICENCE	8)	Operating Licence Number: NOTAVAILABLE	
9)	Vehicle Type: N	IINIBUS	10)	1 X 15 (SEATED) + 0 (STANDING)	
11)	Region: UGU-O	GWINI			
12.1	PORT EDWARD GCILIMA AND TO STORE D1095 G LEFT TO D1092	OWARDS MARGATE TAXI RANK PROCEED WITH RAVEL XOLO SERVICE GRAVEL ROAD PROCEE	REA, PORT EDWARD GRAVEL ROAD -PE D ALONG TOWARDS A TAXI RANK, TURN	D / IZINGOLWENI TAR ROAD, TURN RIGHT PENDUKA TOWARDS ENDUKA MANZAMHLOPHE GRAVEL ROAD PROCEED PASS JABUI IS GDILIMA, KWAMKHIZA STORE - DROP OFF AND PICK UP TURN N RIGHT - OKHUSHWINI GRAVEL ROAD - THOKOTHE ROAD - SER	1
12.2	2206EO2206EZ0	0194263 - GCILIMA TO MARGATE GCILIMA TAXI I	RANK.		
	D203- BHOKODI TURN LEFT R61	SA, STOP AT MHLABULUNGILE SCHOOL, THAND	OKUHLE STORE/SH	OOL PICK UP DROP OFF MQADI STOPPING ZONE, TURN RIGHT HAKA STORE DROP OFF AND PICK UP, PROCEED ALONG D203, IN RIGHT AT ALFORD AVENUE, TURN LEFT IN MARINE DRIVE, TU	IRN
12.3	2206EO2206EZ0	0194265 - 8.GCILIMA ROUTE TO MARGATE.			
	STOPPING ZON PROCEED ALON	E TURN RIGHT D203 BHOKÓDISA, STOP AT MHL	ABULUNGILE SCHO FE, TURN LEFT AT R	IPINI MBAMBI HIGH SCHOOL PICK UP AND DROP OFF, MQADI DOL, THANDOKUHLE / SHAKA STORE DROP OFF AND PICK UP, RAMSGATE TURN OFF, TURN LEFT IN MARINE DRIVE, TURN RIGH	нт
12.4	2206EV2206EZ0	0055166 - GCILIMA TO MARGATE			
	ZONE, TURN RI D203, TURN LEF	GHT D203 - BHODISA, STOP AT MHLABULUNGILE	E SCHOOL, THANDO MSGATE TURN OFF,	- MBAMBI HIGH SCHOOL PICK UP AND DROP OFF, MQADI STOPP OKUHLE / SHAKA STORE DROP OFF AND PICK UP PROCEED ALC F, TURN RIGHT AT ALFORD AVENUE, TURN LEFT IN MARINE DRIV	ONG
12.5	2206EV2206EZ0	0194264 - MVUTSHINI TO MARGATE.			
	D1091 AT BANG RIGHT INTO FAS DRIVE TURN RI	UNI STORE PICK UP BANGUNI STORE, PROCEEI SCADALE ROAD TO RAMSGATE PICK UP AND DF GHT TO MARGATE TAXI RANK, SAME ROUTE BA	D THEN TURN LEFT ROP OFF RAMSGATI	MANKUNTSHANE PICK UP AT MBHELE BUS STOP, TURN RIGHT TO T INTO GRAVEL ROAD OATLANDS TOWARDS GAMALAKHE, TURN TE TURN LEFT WITH R620 TO MARGATE-PROCEED WITH MARINE	1
12.6	FROM MARGAT SOUTHBROOM, AT GCILIMA PH	TURN RIGHT INTO BUSHY VALE NO.1 PROCEED ATHWA HIGH SCHOOL, TURN ON THE R102MARI KE RAMSGATE TURN OFF ON TOLL ROAD, TURN	O ON GRAVEL ROAD NA BEACH, PICK AN	R61 TOWARDS RAMSGATE, USE OLD RAMSGATE ROAD - ROAD D COME OUT AT BUSHY VALE NO.3 D337 - MARINA BEACH, PICK ND DROP OFF ZONE AT SOUTHBROOM, TURN LEFT ON THE R10 D AVENUE, TURN LEFT IN R61 MARINE DRIVE TURN RIGHT INTO	UP
12.7	2206EZ22067A0	0055168 - MVUSHINI TO MARGATE			
	GRAVEL ROAD INTO GRAVEL R STOP AT MBHE	· OATSLANDS - TOWARDS GAMALAKHE, TURN F OAD, PICK UP AND DROP OFF AT THE STAR PO	RIGHT INTO D1097,T INTS RANK, MVUTS	RINE DRIVE ,TURN RIGHT INTO FASCADALE ROAD TURN RIGHT TURN LEFT INTO D1091 AT BUNGANI STORE PROCEED STRAIGH SHINI STOP - OFF AND PICK UP, WILTON ROAD - PROCEED LEFT SHANE ROAD GRAVEL ,TURN AROUND AT MANKUTSHANE RANK	Т
12.8	2206FG21008S1	0055171 - PORT EDWARD TO PORT SHEPSTONE			
	DRIVE - GOLDE SEA PROCEED WITH MARINE D MCDONALDS FA	N MOON, DROP OFF IN MARINE DRIVE - UVONG MARINE DRIVE R61 TOWARDS SHELLY BEACH, J RIVE, STOP AND PICK UP IN MARINE DRIVE (OK RM, STOP AND DROP OFF AT PORT SHEPSTON TURN LEFT IN BAZELY ROAD, TURN LEFT IN CC	O BUS STOP UVONO STOP AT ABRIE SPII D DRIVE-IN), PROCE IE TECHNIKON PRO ONNER STREET, TU	RIVE TOWARDS SHELLEY BEACH, MANABA PICK UP ON MARINE GO - MARINE DRIVE PICK UP AND DROP OFF AT ST. MICHAEL-OI IES MARINE DRIVE AT PICK UP AND DROP OFF ZONE PROCEED EED WITH MARINE DRIVE-PICK UP AND DROP OFF AT OLD OCEED WITH THE R61 - TURN RIGHT AT QUARRY ROAD JRN RIGHT IN MCARTHUR STREET, TURN RIGHT IN DENNIS ITO PORT SHEPSTONE TAXI RANK SAME ROUTE BACK.	N-
12.9	2206FG22067A0	0194261 - PORT EDWARD TO PORT SHEPSTONE	Ξ		
	PICK UP AND DI DROP OFF MAR ALFORD ROAD, STOP, PROCEE AT ST MICHAEL DONALDS FARM LEFT IN BAZLEY RYDER STREET	ROP OFF AT MUNSTER, PROCEED TO TRAFALG, INA BEACH PROCEED TOWARDS SOUTHBROOM AND TURN RIGHT WITH ALFORD TO R620, PROC D WITH MARINE DRIVE UVONGO PICK UP AND D S, PROCEED TO SHELLY BEACH STOP AT ABRI I I STOP AND DROP OFF PORT SHEPSTONE TECH ROAD TURN LEFT INTO CORNNER ROAD TURN	AR PICK UP AND DF M BUS STOP PICK U ZEED WITH R620 MA DROP OFF UVONGO SPIES PICK UP AND HNIKON PROCEED V I RIGHT IN MC ARTH	JRN LEFT TO R61 AND PROCEED WITH R61 TOWARDS MUNSTER ROP OFF AND PROCEED TOWARDS SAN LAMEER PICK UP AND JP AND DROP. PROCEED STRAIGHT WITH R61, TURN LEFT TO ARINE DRIVE TO MANABA PICK UP AND DROP OFF AT MANABA E IO BUS STOP, PROCEED TO ST MICHAELS PICK UP AND DROP O D DROP OFF, PROCEED WITH MARINE DRIVE TOWARDS MC WITH R61TURN RIGHT AT QUARRY ROAD INTERSECTION TURN HUR STREET TURN RIGHT IN DENNIS SHEPSTONE TURN LEFT IN SAME ROUTE BACK TO PORT EDWARD.(CHANGE OF STARTING	BUS IFF

		<b>transport</b> Department: Transport Province of KwaZulu-Natal	GAZETTE LGKZNG49-2023-MAR REGION: ALL
12.10	2206EG2206EZ0	0055162 - MARGATE TO PORT EDWARD	
12.10	FROM MARGAT ROAD,PROCEE EDWARD,PICK THE R620 TOW/	E TAXI RANK TURN LEFT TO MARINE DRI DO WITH TOLL THROUGH SOUTHBHROOM, DP AND DROPOFF AT SAN LAMEER,PROC	/E,PICK UP AT VILLA DEL SOL,TURN RIGHT ALFORD AVENUE 61 - TURN LEFT R61 TOLL PICK UP AND DROP OFF SOUTHBROOM,PROCEED ALONG R620 TOWARDS PORT EED ON THE R620 TOWARDS TRAFALGAR,PICK AND DROP OFF AT TRAFALGAR PROCEED ON AT MUNSTER,PROCEED ON THE R620 PICK UP AND DROP OFF AT IZINGOLWENI TURN ROUTE BACK TO MARGATE.
12.11	2206FG2206FK0	0055163 - 2. PORT EDWARD /IZINGOLWEN	I/BRAEMER/MARGATE ROUTE.
	IZINGOLWENI, 1 ROAD- ENKOME PROCEED TO B	URN RIGHT - GRAVEL ROAD BRAEMAR/ N NI TOWARDS NZIMANDE, PROCEED ALO	URN LEFT INTO BRAEMAR ROAD, PROCEED ALONG BRAEMAR ROAD TOWARDS IZIMANDE ROAD, ENKONENI STORE-DROP OFF AND PICK UP, PROCEED ALONG GRAVEL NG PASS ENTABENI SCHOOL, PROCEED SOMBISI STORE, TURN LEFT D861 TO WOZA VARDS PORT EDWARD PROCEED PAST TONGASI SCHOOL, TONGASI TAXI RANK,BALUNA < SAME ROUTE BACK.
12.12	FROM PORT ED BEACH, TURN L TURN RIGHT IN	EFT TOWARDS IZINGOLWENI, NZIMAKWE TO IZINGOLWENI GRAVEL ROAD PASS JE	N ROAD ROBOTS PROCEED R61 TOLL TOWARDS MARGATE, PROCEED R61 PAST PALM ROAD - TAR ROAD PROCEED TO THE OLD MUNSTER ROAD – MUNSTER SHOPPING CENTRE, RICO STORE, PICK UP AND DROP OFF AT GATE STORE, TONGASI ROAD D1097,TURN RIGHT ROAD, TURN LEFT TO PORT EDWARD TAXI RANK.
12.13	2206FG2206LS1	0055170 - 8. LAMONT ROUTE - MARGATE.	
	PICK AND DROP STOP - STOP O	POFF, MTHOMBOTHI SCHOOL STOPPING 2 FF AND PICK UP - DIP TANK, TURN OFF TO	D D1091, STOP MONDE HIGH SCHOOL PROCEED ALONG D1091 GRAVEL ROAD, DLAMINI STOP ZONE PROCEED ALONG TO LUDIMOLA CLINIC – PICK AND DROP OFF ZONE, LAMONG BIG D SERVICE ROAD NQMWEMABALA, TURN RIGHT TOWARDS SUNDUZA ROAD PROCEED JND AT SUNDUZA TAXI RANK USE THE SAME ROUTE BACK TO MARGATE TAXI RANK AND
12.14	2206FG220BGG	00194259 - PORT EDWARD TO WOZA / NZ	MAKWE ROUTE.
	TURN LEFT TOW	VARDS IZINGOLWENI. NZIMAKWE ROAD ENI GRAVEL ROAD PASS JERICHO STORI	N ROAD ROBOT, PROCEED R61 TOLL TOWARDS MARGATE , PROCEED R61 PALM BEACH, TARR ROAD, PROCEED TO MUNSTER ROAD ?MUNSTER SHOPPING CENTRE, TURN RIGHT E PICK UP AND DROP OFF AT GATE STORE, THONGASI ROAD D1097, TURN RIGHT D0861- D, TURN LEFT TO PORT EDWARD TAXI RANK.
12.15	2206FG220BGG	00194260 - PORT EDWARD - XOLO/ GCILIN	IA ROUTE
	ROAD, TURN RI ROAD, PROCEE DROP OFF AND	GHT PENDUKA TOWARDS GCILIMA AND N D PASS JABULANI STORE D1095 GRAVEL	VARD TAXI RANK TOWARDS XOLO ROUTE TRIBAL AREA, PORT EDWARD/ IZINGOLWENI TARR IARGATE TAXI RANK, PROCEED WITH GRAVEL ROAD PENDUKA MANZAMHLOPHE GRAVEL XOLO SERVICE GRAVEL ROAD, PROCEED ALONG TOWARDS GCILIMA, KWA MKHIZE STORE ? IENI, TURN AROUND AT NKOTHANENI/THUTHUKA TAXI RANK, TURN RIGHT OKHUSHWINI FAXI RANK, TURN AROUND SAME BACK.
12.16	220BGG2206EZ	00194262 - PORT EDWARD TO MARGATE.	
	PICK UP AND DI DROP OFF MAR	ROP OFF AT MUNSTER, PROCEED TO TRAINA BEACH PROCEED TOWARDS SOUTH	OBOT, AT THE ROBOT TURN LEFT TO R61 AND PROCEED WITH R61 TOWARDS MUNSTER AFALGAR PICK UP AND DROP OFF AND PROCEED TOWARDS SAN LAMEER PICK UP AND IBROOM BUS STOP PICK UP AND DROP OFF, PROCEED STRAIGHT WITH R61, TURN LEFT TO , PROCEED WITH R620 TO EMOYENI TAXI RANK, SAME ROUTE BACK TO THE RANK.
12.17	220BGG2206FG	00194258 - PORT EDWARD / BRAEMAR/IZI	NGOLWENI/ MARGATE ROUTE
	IZINGOLWENI, 1 ROAD – ENKON PROCEED TO B	URN RIGHT- GRAVEL ROAD BREAMER /N ENI TOWARDS NZIMAKWE, PROCEED AL	IT EDWARD TURN LEFT INTO BREAMER ROAD. PROCEED ALONG BREAMER ROAD TOWARDS ZIMAKWE ROAD, ENKONENI STORE- DROP OFF AND PICK UP, PROCEED ALONG GRAVEL ONG, PASS ENTABENI SCHOOL, PROCEED SOMPISI STORE, TURN LEFT D861 TO WOZA, OWARDS PORT EDWARD, PROCEED PASS THONGASI SCHOOL, THONGASI TAXI RANK, AXI RANK, SAME ROUTINE BACK.
12.18	220BGY2206EZ0	00194266LAMONT ROUTE- MARGATE .	
	STOP PICK UP / LAMONT BIG ST	AND DROP OFF, MTHOMBOTHI SCHOOL S	AD D1091, STOP MLONDE HIGH SCHOOL, PROCEED ALONG D1091 GRAVEL ROAD, DLAMINI TOPPING ZONE, PROCEED ALONG TO LUDIMALA CLINIC PICK UP AND DROP OFF ZONE, I, TURN OFF TO SERVICE ROAD NGWEMABALA, TURN TOWARDS SUNDUZA TAXI RANK. USE ETURN.
12.19	FROM WOZA NH ALONG D0861 T RIGHT INTO R6	URN LEFT P69 DROP OFF KWAMHAMBUL	ZA PICK AND DROP OFF KWANDELU, PROCEED TO MSINSINI PICK AND DROP OFF, PROCEED A, TURN RIGHT D1097, PROCEED ALONG PICK AND DROP AT THONGATHI BUS STOP, TURN NROP, THEN PROCEED TO PORT EDWARD AT THE ROBOT TURN RIGHT TO IZINGOLWENI AND
12.20	FROM PHENDU DROP AT THOK PICK AND DROP	OTHE, PROCEED PASS OKHUSHWINI, PRO TO SOUTHBROOM, TURN LEFT WITH R6	EED ALONG WITH P732 PICK AND DROP AT MANZAMHLOPHE MPCC, PROCEED PICK AND OCEED PICK AND DROP THOLOTHE, PROCEED PICK AND DROP OFF JABULA INN, PROCEED 20 PICK UP AND DROP OFF AT PISTOL SALOON, PROCEED TO RAMSGATE BUS STOP PICK IK AND RETURN BACK USING THE SAME ROUTE.
12.21	FROM BRAEMA MUNSTER ROA BOTH JOIN R61 WITH R61 PICK	D, T JUNCTION TURN LEFT OR RIGHT TO PROCEED PICK AND DROP PASS TRAFA AND DROP, RAMSGATE NORTH OFF RAM	ROAD, TURN LEFT INTO P69 PICK UP AND DROP OFF AT GATE STORE, PROCEED TO MUNSTER PICK AND DROP AT MUNSTER SHOPPING CENTER, THEN TURN LEFT INTO R61 LGAR, SAN-LAMEER, PROCEED PICK AND DROP MARINA BEACH, SOUTHBROOM, PROCEED P PASS ALFORD ROAD, TURN LEFT INTO R620 PICK AND DROP AT RAMSGATE NORTH BUS XI RANK AND RETURN BACK USING THE SAME ROUTE.
12.22	FROM NKONEN DROP OFF BHA PROCEED PICK DROP OFF SOU	MBULA TAXI RANK, PROCEED PICK AND I AND DROP TRAFALGAR, PROCEED PICK TH BROOM, TURN LEFT R620 PICK AND D	CEED WITH D0861 PICK AND DROP KWANDELU, PROCEED MSINSINI TURN LEFT INTO P69 PROP AT GATE STORE, PROCEED TO MUNSTER SHOPPING CENTRE, TURN LEFT INTO R61 AND DROP SAN-LAMEER, PROCEED PICK AND DROP MARINA BEACH, PROCEED PICK AND ROP PISTOL SALOON, THEN PROCEED PICK AND DROP AT RAMSGATE BUS STOP, THEN RGATE) TAXI RANK AND RETURN BACK USING THE SAME ROUTE.
12.23	FROM KWALATS	, PROCEED PASS SOUTHBROOM, TURN L	LEFT INTO R61 PICK AND DROP MUNSTER, TRAFALGAR, SAN-LAMEER, PICK AND DROP LEFT INTO R620 PICK AND DROP PASS PISTOL SALOON, PROCEED PICK AND DROP PASS GATE/EMOYENI CENTRE TAXI RANK AND RETURN BACK USING THE SAME ROUTE.



### GAZETTE LGKZNG49-2023-MAR

**REGION: ALL** 

12.24 KZPRERC2807565 - KWALATSHODA TO PORT EDWARD FROM KWALATSHODA PROCEED TO KWALATSHODA PROCEED TO KWALATSHODA ROAD, TURN RIGHT R61, PROCEED PICK AND DROP PASS MATIRSON SQUARE, PICK AND DROP ESTUARY HOTEL, PROCEED AND TURN RIGHT AT THE ROBOT TO IZINGOLWENI ROAD, PROCEED AND TURN LEFT INTO PORT EDWARD TAXI RANK AND RETURN BACK USING THE SAME ROUTE.

	transport Department:		GAZETTE
4	Transport Province of KwaZulu-Natal		REGION: ALL
1)	Application Number: APP0151625	2)	Gazette Number: LGKZNG49-2023-MAR
3)	Applicant: AS MBOTHO ID NO. 8410210460088 Association: IZINGOLWENI TAXI OWNERS ASSOCIATION	4)	Applicant Address: PO BOX 215 IZINGOLWENI 4260
5)	Existing Licence Holder: NOT APPLICABLE ID NO. NOT APPLICABLE	6)	Existing Licence Holder Address: NOT APPLICABLE
7)	Type of application: NEW OPERATING LICENCE	8)	Operating Licence Number: NOTAVAILABLE
9)	Vehicle Type: MINIBUS	10)	1 X 15 (SEATED) + 0 (STANDING)
11)	Region: UGU-OGWINI		
12.1	21008S21004R10050684 - IZINGOLWENI TO DURBAN		
	FROM APPROVED TAXI RANK IN IZINGOLWENI, TURN LEFT INTO N2-22 RANK. OFFLOAD, LOAD AND RETURN ALONG THE FORWARD ROUTE IN		LEFT INTO M4. PROCEED ALONG M4 TO DURBAN APPROVED TAXI
12.2	21008S21008S00050687 - IZINGOLWENI TO EDEN STORE		
	FROM IZINGOLWENI TAXI RANK TAKE P284 TO EDEN STORE APPROVE REVERSE.	D TAXI RANI	K. OFFLOAD, LOAD AND RETURN ALONG THE FORWARD ROUTE IN
12.3	21008S21008S00050709 - IZINGOLWENI RURAL TO HARDING		
	FROM IZINGOLWENI TAXI RANK TURN LEFT TO N2-22.PROCEED ALONG FORWARD ROUTE IN REVERSE.	G N2-22 INTC	HARDING TAXI RANK.OFFLOAD, LOAD AND RETURN ALONG THE
12.4	21008S21008S00050719 - IZINGOLWENI TO MARGATE		
	FROM IZINGOLWENI TAXI RANK TAKE P284 AND TURN LEFT TO P732 A ROUTE.	ND STRAIGH	IT TO MARGATE TAXI RANK AND RETURN ALONG THE SAME
12.5	21008S21008S00050732 - FROM IZINGOLWENI TAXI RANK TAKE P284, T RETURN ALONG THE FORWARD ROUTE IN REVERSE.	URN LEFT TO	D P57 ROAD AND INTO BIZANA TAXI RANK. OFFLOAD, LOAD AND
12.6	21008S21008S00050736 - IZINGOLWENI TO ORIBI FLATS		
	FROM IZINGOLWENI TAXI RANK TURN TO N2-22 ORIBI FLATS AND RET	URN ALONG	THE SAME ROUTE.
12.7	21008S21008S00050769 - IZINGOLWENI TO THONJENI / MAHLABATHINI		
	FROM IZINGOLWENI TAXI RANK, TURN LEFT TO N2-22, TURN RIGHT TO	D860 TO TH	IONJENI / MAHLABATHINI AND RETURN ALONG THE SAME ROUTE.
12.8	21008S21008S00050773 - IZINGOLWENI TO THUNGWA TAXI RANK.		
	FROM IZINGOLWENI TAXI RANK TURN LEFT TO N2-22, TURN RIGHT TO FORWARD ROUTE IN REVERSE.	D1084 TO TH	HUNGWA TAXI RANK. OFFLOAD, LOAD AND RETURN ALONG THE
12.9	21008S2100HE10050765 - IZINGOLWENI TO PORT SHEPSTONE TAXI RA	NK.	
	FROM IZINGOLWENI TAXI RANK TAKE P284, THEN TURN LEFT TO N2-22 THE SAME ROUTE.	2 STRAIGHT	THROUGH TO PORT SHEPSTONE TAXI RANK AND RETURN ALONG
12.10	22064C2206LS10050681 - IZINGOLWENI TO CHIBINI		
	FROM APPROVED TAXI RANK IN IZINGOLWENI TURN RIGHT INTO P284 RETURN ALONG THE FORWARD ROUTE IN REVERSE.	,INTO N2,TUF	RN LEFT INTO P58, TO CHIBINI TAXI RANK. OFF LOAD, LOAD AND
12.11	2209WC2209WC00050609 - IZINGOLWENI TO GCILIMA BAMBULA		
	FROM APPROVED TAXI RANK IN IZINGOLWENI, INTO P284. PROCEED A P732 ROAD TO GCILIMA TAXI RANK, OFFLOAD, LOAD AND RETURN ALC		

		transport		GAZETTE	
2		Department:			
		Transport		REGION: ALL	
	ANA STATE AND SALVE	Province of KwaZulu-Natal		REGION. ALL	
1)	Application Nun	nber: APP0151627	2)	Gazette Number: LGKZNG49-2023-MAR	
3)	Applicant: MS G ID NO. 59101452 Association: QC		4)	Applicant Address: MTWALUME COMBINED SCHOOL P/BAG 533 UMZINTO	
5)		e Holder: NOT APPLICABLE	6)	4200 Existing Licence Holder Address:	
	ID NO. NOT APP	PLICABLE	-	NOT APPLICABLE	
7)	Type of applicat	ion: NEW OPERATING LICENCE	8)	Operating Licence Number: NOTAVAILABLE	
9)	Vehicle Type: M	INIBUS	10)	1 X 15 (SEATED) + 0 (STANDING)	
11)	Region: UGU-O	GWINI			
12.1	22066V2206LS10	0056319 - UMZINTO TO QOLOQOLO			
	FROM APPROVE	ED TAXI RANK LOAD AND PROCEED WITH P197 AND PR	OCEED WITH	P75 TO QOLOQOLO LOCATION.	
12.2	22067A2206LS10	0056323 - PORT SHEPSTONE TO QOLOQOLO			
10.0		ED TAXI RANK LOAD AND PROCEED WITH R102 PROCE	ED SPOFU RO	DAD TO LELLAS DRIFT 5 TO QOLOQOLO LOCATION.	
12.3					
12.4		0056318 - EMADUNGENI TO DURBAN.	LUS DRIFT ST	PROCEED WITH D955 TO HELLOS TO UMZINTO TAXI RANK.	
	TAXI RANK DRO	P OFF ONLY PROCEED WITH P22 PROCEED WITH P23 I UGH JOYNER ROAD PROCEED WITH M35 DROP OFF ON	ROAD VIA SC NLY PROCEEI	TH ROAD P75 PICK UP PROCEED WITH ROAD P197 VIA UMZINTO OTBURGH DROP OFF ONLY PROCEED WITH N2 FREEWAY VIA D WITH M35 DROP OFF ONLY PROCEED WITH PROSPECTON ROAD BAN RANK DROP OFF AND LOAD BACK TO EMADUNGENI.	
12.5	2206LS2206LS00	0056320 - DURBAN TO QOLOQOLO.			
	FROM APPROVE TAXI RANK LOAD AND PROCEED WITH M4 PROCEED WITH N2 SOUTH AND PROCEED WITH P197 TO P75 AND QOLOQOLO GET TO LOCATION.				
12.6	2206LS2206LS00	0056322 - TURTON TO QOLOQOLO.			
		ED TAXI RANK LOAD AND PROCEED TO SPOFU ROAD P	ROCEED WIT	H LELLOS DRIFT 5 TO QOLOQOLO LOCATION.	
12.7		0056324 - DURBAN TO NOMOYI			
		ED TAXI RANK LOAD AN PROCEED N2 SOUTH AND PRO LELLOS DRIFT 5 TO D955 TO NOMOYI LOCATION.	CEED WITH N	14 PROCEED N2 SOUTH AND PROCEED WITH P197 TO P75 AND	
12.8	2206LS2206LS00	0056325 - DURBAN TO EMADUNGENI			
	TO MADUNGENI	ROAD TO MADUNGENI AREA.	WITH N2 SO	UTH PROCEED WITH P197 TO P75 PROCEED WITH UMGAI ROAD	
12.9		0056328 - DADENI TO DURBAN			
		ED TAXI RANK LOAD AND PROCEED WITH D955 PROCEI RWICK AVENUE.	ED LELLOS D	RIFT TO P75 PROCEED WITH N2 NORTH PROCEED WITH M4	
12.10	2206LS2206LS00	0056329 - HYMAN TO TURTON			
	_	ED TAXI LOAD PROCEED WITH LELLOS DRIFT 5 PROCE	EWD WITH SF	POFU ROAD TO TURTON LOCATION.	
12.11		0056330 - LELLOS DRIFT TO TURTON			
12.12		ED TAXI RANK LOAD PROCEED WITH LELLOS DRIFT 5 T 0056331 - LELLOS DRIFT TO DURBAN	O SPOFU RO	AD PROCEED TO TURTON LOCATION.	
12.12	FROM APPROVE		OCEED WITH	D955 BHOBHWENI LOATION PROCEED TO R102 PROCEED WITH	
12.13		0056332 - EMADUNGENI TO UMGOHA			
			ROAD PROCE	EED WITH P75 TO P197 PROCEED TO UMHOHA TAXI RANK.	
12.14	2206LS2206SH10056326 - QOLOQOLO TO SCOTTBURGH				
	FROM APPROVED TAXI RANK LOAD PROCEED WITH P75 PICK UP PROCEED WITH P197VIA UMZINTO PROCEED WITH P22 TO P23 TO SCOTTBURGH TAXI RANK.				
12.15	2206SH2206LS10056327 - SCOTTBURGH TO QOLOQOLO				
		ED TAXI TRANK LOAD PROCEED WITH P23 TO P22 PROC	CEED WITH P	197 TO P75 TO QOLOQOLO LOACTION.	
12.16		0055990 - QOLOQOLO TO UMZINTO.			
12.17	_	LO TAXI RANK PICK UP AND PROCEED WITH ROAD P75 0055993 - QOLOQOLO TO PORT SHEPSTONE	JOINING UM	ZINTO TAXI RANK DIRECT AND RETURN.	
12.17	FROM QOLOQO			PICK UP AND PROCEED WITH SPOFU ROAD PICK UP AND	
L		LIVE SILLEOF TO FORT OFFICIAL OF ONE HANK AND LOAD	2.101110.001		



## transport

Department: Transport **Province of KwaZulu-Natal** 

# GAZETTE

LGKZNG49-2023-MAR REGION: ALL

•

12.18 2209WC2206LS00055991 - QOLOQOLO TO DURBAN.

FROM QOLOQOLO TAXI RANK PICK UP AND PROCEED WITH P197 ROAD, FROM P19 TO N2 FREEWAY PROCEEDING TO DURBAN JOYNER ROAD DROP OFF ONLY PROCEED TO M35 ROAD DROP OFF ONLY PROCEED WITH PROSPECTON ROAD JOINING OLD MAIN ROAD ISIPINGO JOINING M35 DROP OFF ONLY PROCEED TO R102 DROP OFF ONLY PROCEED WITH HIMALAYA ROAD DROP OFF ONLY PROCEED TO M4 FREEWAY TO DURBAN RANK IN WARWICK AVENUE AND RETURN USING M4 FREEWAY BACK TO N2 DIRECT AND RETURN TO KWA QOLOQOLO.
2209WC2206LS00055995 - NOMOYI TO DURBAN
FROM NOMOYI /SNAGQU PICK UP AND PROCEED WITH D955 ROAD PICK UP PROCEED WITH LELLOS DRIFT 5 PICK UP A PROCEED WITH ROAD P75 PICK UP AND PROCEED WITH ROAD P197 INTO UMZINTO TAXI RANK, DROP OFF ONLY WITH ROAD P22 JOIN P23 ROAD INTO SCOTTBURGH TAXI RANK DROP OFF ONLY PROCEED WITH N2 FREEWAY INTO ISIPINGO DROP OFF ONLY, PROCEED WITH JOYNER ROADE DROP OFF ONLY PROCEED WITH M35 DROP OFF ONLY, CROSS PROSPECTON ROAD WITH RANA ROAD DROP OFF ONLY PROCEED WITH M35 DROP OFF ONLY CROSS PROSPECTON ROAD WITH RANA ROAD DROP OFF ONLY PROCEED.
2209WC2209WC00055992 - QOLOQOLO TO TURTON
FROM QOLOQOLO PROCEED WITH P75 PICK UP AND PROCEED WITH LELLOS DRIFT 5 PICK UP PROCEED WITH SPOFU ROAD PICK UP AND PROCEED TO TURTON RANK AND LOAD BACK TO QOLOQOLO.

		transport		GAZETTE	
-9		Department:		LGKZNG49-2023-MAR	
4		Transport Province of KwaZulu-Natal		REGION: ALL	
1)	Application Nun	nber: APP0151628	2)	Gazette Number: LGKZNG49-2023-MAR	
3)	Applicant: SX SI ID NO. 84102454 Association: GA		4)	Applicant Address: P.O BOX 256 GAMALAKHE	
5)	Existing Licence ID NO. NOT APP	Holder: NOT APPLICABLE LICABLE	6)	4249 Existing Licence Holder Address: NOT APPLICABLE	
7)	Type of applicat	ion: NEW OPERATING LICENCE	8)	Operating Licence Number: NOTAVAILABLE	
9)	Vehicle Type: M	INIBUS	10)	1 X 15 (SEATED) + 0 (STANDING)	
11)	Region: UGU-O	GWINI			
12.1	2206EX22067A00	0055114 - GAMALAKHE TO PORT SHEPSTONE VIA SHELLY	BEACH R	OUTE DESRIPTION:	
	PROCEED TO RE SHEPSTONE ST LEFT ONTO MBA ROAD, TURN RIG STREET OR STR ABOVE.	320, TURN RIGHT ONTO R012, TURN LEFT ONTO BAZLEY S REET AND BACK, TURN LEFT ONTO RYDER STREET, TURN INGO VALLEY AND BACK, TURN LEFT ONTO ALBERVILLE F HT ONTO N2 AND BACK TO R102, TURN LEFT ONTO MAIN (AIGHT TO AIKEN STREET, TURN RIGHT ONTO R102/ N2, TU	TREET, T I LEFT ON IOAD, TUI HARDING	USING KNOX GORE ROAD, TURN LEFT ONTO MARINE DRIVE, URN RIGHT ONTO REVNOLD STREET, TURN LEFT ONTO DENNIS ITO BAZLEY STREET, TURN LEFT ONTO REYNOLD STREET, TURN RI LEFT ONTO UMZIMKHULU SUGAR MILL ROAD /OLD DURBAN THROUGH ESCOMBE STREET, TURN RIGHT ONTO REYNOLD ONTO R620 BACK TO GAMALAKHE USING THE ROUTE MENTIONED	
	STOPPING POIN	ITS.			
	PASSENGERS IN DRIVE IN NASH 3 SHEPSTONE PR SCHOOL, PORT SHEPSTONE PR PRIMARY, MERL APPROVED.	I THE FOLLOWING AREA: ST MICHAELS, SURF BAY, MYOL SERVICE STATION, ESAVIDI TECHNICAL COLLEGE, ZEBRA OVINCIAL HOSPITAL, PORT SHEPSTONE POST OFFICE SH SHEPSTONE JUNIOR PRIMARY, PORT SHEPSTONE SENIO IMARY, PORT SHEPSTONE SECONDARY SCHOOL, JAI HIN EWOOD SECONDARY, MARBURG SECONDARY, MERLEWC	A, BEAXH -MBANGC OPRITE C R PRIMAF DU PRIMA DOD PRIM	HECKERS, O.K. FURNITURE STORE, PORT SHEPSTONE HIGH RY, SUID-NATAL HOERSKOOL, SUID-NATAL PRIMERE SKOOL, PORT RY, R.A. ENGAR PRIMARY, MARBURG PRIMARY, MERLEWOOD ARY AND MERLEWOOD PRE-PRIMARY SCHOOL. DECISION:	
12.2		0056412 - GAMALAKHE TO PORT SHEPSTONE ROUTE DES			
	FROM GAMALAKHE TOWNSHIP, TURN LEFT ONTO IZOTSHA/ OLD MAIN BUSHVALE ROAD, TURN RIGHT ONTO R102, TURN LEFT ONTO MAIN HARDING ROAD TO ESCOMBE STREET, TURN IGHT ONTO AIKEN STREET, TURN LEFT ONTO REVNOLD STREET, TURN LEFT ONTO BAZLEY STREET, TURN RIGHT ONTO N2/R102, TURN LEFT ONTO R620, TURN LEFT ONTO MARINE DRIVE, TURN LEFT ONTO REVNOLD STREET, TURN LEFT ONTO BAZLEY STREET, TURN RIGHT ONTO N2/R102, TURN LEFT ONTO R620, TURN LEFT ONTO MARINE DRIVE, TURN LEFT ONTO REVNOLD STREET, TURN LEFT ONTO BAZLEY STREET, TURN RIGHT ONTO N2/R102, TURN LEFT ONTO R620, TURN LEFT ONTO MARINE DRIVE, TURN LEFT ONTO BAZDEY TO MARGATE TOWN, TURN RIGHT ONTO BAZLEY STREET, TURN LEFT ONTO MARGATE STOND VARTSKI DRIVE, PROCEED TO ROOSEVELDT ROAD, TURN LEFT ONTO TEDDER ROAD AND BACK, TURN LEFT ONTO BOBBY LOCK ROAD, TURN NOTO LOUIS BOTH AVENUE, TURN LEFT ONTO LINKS ROAD, PROCEED TO BOBBY LOCK ROAD, AND TURN RIGHT ONTO BUSHVALE ROAD OR FROM BOBBY LOCK ROAD TURN RIGHT TO LINKS ROAD, TURN LEFT ONTO BOBBY LOCK ROAD, AND TURN RIGHT ONTO BUSHVALE ROAD TO GAMALAKHE OR BACK TO PORT SHEPSTONE. STOPPING POINTS: PICK UP AND DROP OF PASSENGERS FROM THE FOLLOWING AREAS: GAMALAKHE TOWNSHIP, INKULU, QINABOUT, ESIGEDLENI, KWAXABA, EMQOLOMBENI, MARBURG, PORT SHEPSTONE TOWN, ZEBRA / MBANGO VALLEY, OGWINI REGIONAL OFFICE, NASH SERVICE STATION, PORT SHEPSTONE, ESAVIDI TECHNICAL COLLEGE, PORT SHEPSTONE HOSPITAL, PICK 'N PAY, PORT SHEPSTONE POST OFFICE, O.K. FURNITURE, SHOPRITE CHECKERS, OLD MAC DONALD, DAWN VIEW, BEACH TERMINUS, MYOLA, SURF BAY, ST MICHAEL'S SHELLY BEACH, ESKOM, IVUNGU, IKOMIT EZINYONINI, MANABA FEDERATED TIMBERS, BP GARAGE, ENGRI E GARAGE, SPAR SUPERMARKET, MANABA, ENKONGWENI, MARGATE TOWN, CHECKERS, SCHOOL, MARGATE PROVINCIAL HOSPITAL, MARGATE POLICE STATION, PICK 'N PAY, VILLAGE OF HAPPINESS, MARGATE SPORTS SCHOOL, MARGATE PROVINCIAL HOSPITAL, MARGATE POLICE STATION, PICK 'N PAY, VILLAGE OF HAPPINESS, MARGATE SPORTS SCHOOL, MARGATE PROVINCIAL HOSPITAL, MARGATE EPOLICE STATION, PICK 'N PAY, VILLAGE OF HAPPINESS, MARGATE SPORTS SCHOOL, MARGATE PR				
12.3	2206EX22067A00	0056413 - GAMALAKHE TO PORT SHEPSTONE VIA IZOTSHA	L .		
	FROM GAMALAKHE TOWNSHIP PROCEED TO LAMALIA, TURN LEFT ONTO IZOTSHA/ BUSHVALE ROAD, PROCEED TO MARBURG, TURN LEFT ONTO HARDING ROAD/ N2 AND BACK, TURN LEFT ONTO UMZIMKHULU SUGAR MILL ROAD, TURN RIGHT ONTO ALBERSVILLE ROAD, TURN RIGHT ONTO MBANGO VALLEY ROAD AND BACK, TURN RIGHT ONTO ALBERSVILLE ROAD, PROCEED ONTO REYNOLD STREET, TURN LEFT ONTO DENNIS PORT SHEPSTONE STREET, PROCEED TO MARINE DRIVE AND BACK, TURN RIGHT ONTO REYNOLD STREET, TURN LEFT ONTO DENNIS PORT ONTO R102, TURN LEFT ONTO R102, TURN LEFT ONTO ALBERSVILLE ROAD, PROCEED ONTO REYNOLD STREET AND BACK TO GAMALAKHE. STOPPING POINTS: GAMALAKHE - MARGATE TAXI OWNERS ASSOCIATION'S TAXIS TRANSPORT PASSENGERS FROM GAMALAKHE TOWNSHIP, IMKULU, QINABOUT, ESIGEDLENI, EMOQLOMBENIAND THEMBALIHLE FULL OF PASSENGERS PICKING AND DROPPING OF PASSENGERS IN THE FOLLOWING AREA-: IZOTSHA, EMNQAMULEZWENI, SKOGHEIM, MARBURG BATES AND PORT SHEPSTONE TOWN, PICK AND DROP OFF LEARNERS AT MARBURG SECONDARY, MELERWOOD SECONDARY, MERLEYWOOD PRIMARY, MARBURG DRIMARY, ARE ENGOND PRE-PRIMARY. AN ENGAR PRIMARY, PORT SHEPSTONE PRIMARY, JAI HINDU PRIMARY, PORT SHEPSTONE SECONDARY, PORT SHEPSTONE JUNIOR AND SENIOR PRIMARY, SUID-NATAL HOERSKOL. PORT SHEPSTONE PROVINCIAL HOSPITAL, PORT SHEPSTONE HIGH SCHOOL, PICK 'N PAY, PORT SHEPSTONE POST OFFICE, O.K. FURNITURE, SHOPRITE CHECKERS AND BACK TO GAMALAKHE TOWNSHIP.				
12.4	2206EX22067A00	0056418 - GAMALAKHE VIA MARGATE TO PORT SHEPSTON	E ROUTE	DESCRIPTION	
	MARGATE USING ALEXANDER RO ROAD, PROCEEL LEFT ONTO BAZ STREET, AND B/ STREET, TURN II ROAD, TURN RIG THE SAME ROU PASSENGERS F CHECKERS, MAI MARGATE AIRP( EZINYOWINI, KO SERVICE STATIG N'PAY, PORT SH SENIOR PRIMAR JAIHINDU, MARE	AD, TURN RIGHT ONTO TEDDER STREET, PROCEED TO LU O TO ROOSEVELDT STREET, WARSTKI DRIVE, TURN LEFT LEY STREET, TURN RIGHT ONTO CONNER STREET, TURN ACK TO RYDER STREET, TURN RIGHT ONTO ESCOMBE ST LEFT ONTO MBANUO VALLEY ROAD AND BACK, TURN LEF BHT ONTO N2 AND BACK. TURN LEFT ONTO MAIN HARDIN ROM THE FOLLOWING AREAS: CHECKERS, PRIDE AND PR RGATE SPORTS SCHOOL, MARGATE PRE - PRIMARY, VILL, DRT, EZIMSIMBINI, /LUSTRE PLATINU, KWAMALANDELA, KV MITI, ST MICHAEL'S, SUFR BAY, ESKOM, SHELLY BEACH, 1 >N, PORT SHEPSTONE/ESYIDI TECHNICAL COLLEGE, DUW EPSTONE HIGH SCHOOL, PORT SHEPSTONE PROVINCIAL Y, SUID NATAL HOER SKOOL, PORT SHEPSTONE SENIOR	CEED TO DUIS BOTTO ONTO R6 LEFT ON REET, TU I ONTO A à ROAD, I FROM OI IDE, MAR AGE OF H VAGXAG2 MYOLA, BI INI REGIO HOSPITA PRIMARY RE/PRIMA	WARSTKI DRIVE, ROOSEVELDT STREET, TURN RIGHT ONTO HA AVENUE, LINKS ROAD, BOBBY LOCK AND BACK TO PETER 20, PROCEED TO MARINE DRIVE, TURN RIGHT ONTO R102, TURN TO REYNOLD STREET, TURN LEFT ONTO DENNIS SHEPSTONE RN LEFT ONTO ROBINSON STREET, TURN LEFT ONTO REYNOLD LBERSVILLE ROAD, TURN LEFT ONTO UNZIMKHULU/OLD DURBAN PROCEED TO ESCOMBE STREET, RETURN TO MARGATE USING UR PICK UP POINTS IN MARGATE PICK UP AND DROP OFF GATE TOWN, MARGATE POLICE STATION, PICK 'N PAY, SHOPRITE APPINESS, MARGATE PRIVATE HOSPITAL, EXTENSION 387, (A, SOUTH COAST ACADEMY, ENKONGWENI, MANABA, EACH TERMINUS, DRIVE INN, DAWN VIEWOLD MAC DONALD, NASH NAL OFFICE, OSLO BEACH, /ZEBRA/ UMBAUGO VALLEY, PICK L, PORT SHEPSTONE JUNIOR PRIMARY, PORT SHEPSTONE , PORT SHEPSTONE JUNIOR PRIMARY, PORT SHEPSTONE , RY, MERLEWOOD SECONDARY, MARBURG SECONDARY, AND	

*	1		
		transport	GAZETTE
- Gr		Department:	LGKZNG49-2023-MAR
4		Transport <b>Province of KwaZulu-Natal</b>	REGION: ALL
12.5		0055111 - GAMALAKHE TO MARGATE.	
12.5	FROM GAMALAH TURN LEFT ONT PASS SEASLOP MARINE DRIVE, SHEPSTONE ST ONTO MBANGO RIGHT ONTO R1	KHE TAXI RANK, TURN RIGHT INTO BUSHV/ TO LOUIS BOTHA AVENUE, TURN RIGHT INT ES, PROCEED TO WARTSKI DRIVE, THROU TURN RIGHT ONTO R102, TURN LEFT ONTO REET AND BACK, TURN LEFT ONTO RYDEF VALLEY ROAD AND BACK TO ALBERSVILLI 02 AND BACK, TURN LEFT ONTO MAIN HAF	LE ROAD, TURN LEFT INTO BOBBY LOCK, TURN RIGHT INTO TEDDER ROAD AND BACK, O BOBBY LOCK, TURN, RIGHT ONTO LINKS ROAD, TURN RIGHT ONTO ROOSEVELDT ROAD, GH ERASMUS ROAD, TURN RIGHT ONTO MARINE DRIVE, PROCEED TO R620 THROUGH TO D BAZLEY STREET, TURN LEFT ONTO REYNOLD STREET, TURN LEFT ONTO DENNIS I STREET, TURN RIGHT ONTO ESCOMBE STREET, TURN LEFT ONTO REYNOLD, TURN LEFT ROAD, TURN RIGHT ONTO UMZIMKHULU SUGAR MILL ROAD PROCEED TO MARBURG, TURN DING ROAD OR PROCEED TO R102 AND BACK TO PORT SHEPSTONE.
	STOPPING POIN		
	UP AND DROPP HOSPITAL MARK STATION, VILLA EZINYONINI, IVU SERVICE STATIO PAY, PORT SHE SHEPSTONE HIN SHEPSTONE PF	ING OFF PASSENGERS IN THE FOLLOWING GATE SPORT SCHOOL, MARGATE PRE-PRII GE OF HAPPINESS, CHECKERS, PICK N PA JNGU, IKOMITI ST MICHAEL'S SURF BAY, SI ON, PORT SHEPSTONE / ESAVIDI TECHNIC, PSTONE PROVINCIAL HOSPITAL, PORT SH GH SCHOOL, PORT SHEPSTONE JUNIOR PI IIMARY SCHOOL, PORT SHEPSTONE SECO OL, R.A ENGAR PRIMARY SCHOOL, MERLE	EDLENI, EMQOLOMBENI, ESIKHALENI, THEMBALIHLE AND KWAXABA TO MARGATE, PICKING AREA: MARGATE EXTENSION 387, EZINSIMBI/ LUSTRE PLATING, MARGATE PRIVATE MARY SCHOOL, MARGATE PRIMARY SCHOOL, SOUTH COAST ACADEMY, MARGATE POLICE (, SHOPRITE CHECKERS, KWAMALANDELA, KWAGXAGXA, ENKONGWENI, MANABA, IELLY BEACH, MYOLA BEACH TERMINUS, OLD MAC DONALD, DRIVE-IN, DAWN VIEW, NASH AL COLLEGE, OGWINI REGIONAL OFFICE, OSLO BEACH, ZEBRA/MBANGO VALLEY, PICK 'N EPSTONE POST OFFICE, SHOPRITE CHECKERS IN PORT SHEPSTONE TOWN, PORT IMMARY SCHOOL, JAIHINDU PRIMARY SCHOLL, MARBURG SECONDARY SCHOOL, MARBURG WOOD SECONDARY SCHOOL, MERLEWOOD PRIMARY SCHOOL AND SUID-NATAL PRIMERE
12.6	2206EX2206EZ0	0056417 - GAMALAKHE VIA MARGATE VIA IV	UNGU/ST MICHAEL/SHELLY BEACH/IZOTSHA ROUTE DESCRIPTION:
	ESKOM, SHELLY TO WARSTKI DF LOCK AND BACI ASSOCIATION'S QIMAABOUT, ES HAPPINESS, MA	Y BEACH AND BACK STILL USING MARINE D RIVE ONTO ROOSEVELDT STREET PICKING (, USING THE SAME ROUTE AS MENTIONEI TAXIS PICK UP AND DROP OFF PASSENGE SIGEDLENI, KWAXABA, ST MICHAELS, SHEL RGATE PRIVATE HOSPITAL, MARGATE SPU VI, LUSTRE PLATING OR VIA ZOTSHA USING	D LAMALIA STRAIGHT TO ST MICHAEL'S, TURN LEFT ONTO MARINE DRIVE, PAST SURF BAY, RIVE, TURN LEFT INTO MARGATE TOWN, TURN RIGHT ONTO ERASMUS ROAD, PROCEED UP AND DROPPING OF PASSENGERS, PROCEED ONTO TEDDER STREET, ACROSS BOBBY D- ABOVE BACK TO GAMALAKHE TOWNSHIP.STOPPING POINTS: MARGATE - GAMALKHE RS FROM GAMALAKHE TOWNSHIP, INKULU, THEMBALIHLE, EMOQOLOMBENI, ENSAMUVINI, Y BEACH, IVUNGU EZINYONINI, MANABA, ENKONGWENI, MARGATEIN TOWN, VILLAGE OF DRT SCHOOL, MARGATE PRE-PRIMARY, MARGATE PRIMARY, SOUTH COAST ACADEMY, & BUSHYVALE ROAD ZOTSHA, TURN RIGHT ONTO R39, IE SHELLY BEACH, JOIN MARINE
12.7	KZPRERC27249	3/1 - 1.4 GAMALAKHE TO MARGATE	
	ALTERNATE RO	UTE 2	
	FORWARD JOUI	RNEY	
	ALONG D202, TI 5 / VIENNA DR, E UVONGO — TUF OFF EN ROUTE SEASLOPES RD TURN LEFT INT( INTO AND ALON COLLINGWOOD RETIEF ST 67 — MC CULLUM RD AND ALONG MA ALONG TEDDEF DROP OFF NEX PUBLIC LIBRAR NORTH DR — PI 2 — 82 AND BAC LEFT INTO AND EMOYENI TAXI F	JRN LEFT INTO AND ALONG HILLSIDE CRES 30ND AVE / TURN RIGHT INTO AND ALONG 30ND AVE / TURN RIGHT INTO AND ALONG WADEBRIDGE RETURN TO UVONGO DR TURN RIGHT INT , TURN LEFT INTO AND ALONG BAUHANIA, 0 AND ALONG AZALEA ST 9, 93, TURN LEFT IG WINGATE AVE, TURN LEFT INTO AND ALONG RALL 184 44, TURN LEFT INTO AND ALONG RALL 29, TURN LEFT INTO AND ALONG RALL 29, TURN LEFT INTO AND ALONG ROSE¥ 89 — 1, TURN RIGHT INTO AND ALONG GAU UREEN ST, TURN LEFT INTO AND ALONG LA UREEN ST, TURN LEFT INTO AND ALONG J 3 AVE / SHEPSTONE AVE 10 — PICK UP AND Y, TURN RIGHT INTO AND ALONG NORTH D Y, TURN RIGHT INTO AND ALONG NORTH D K, TURN LEFT INTO AND ALONG NORTH D ALONG WARTSKI DR— PICK UP AND DROF 7ANK.	UTE AS PER 1.4 ABOVE UP TO R620 AT ST MICHAEL'S — ON — SEA, TURN RIGHT INTO AND CC., NOLANGENI RD 5 — 84, FAIRWAY 1— 17 TO VENICE DR / BERON DR / GRINDEWALD DR MARINE DR, TURN RIGHT INTO AND ALONG OSTEN DR 28, 32 – PICK UP AND DROP OFF AT R0, TURN RIGHT INTO AND ALONG PIONEER RD //VONGO DR / D687 — PICK UP AND DROP OFF AT R0, TURN RIGHT INTO AND ALONG PIONEER RD //VONGO DR / D687 — PICK UP AND DROP OFF AT R0, TURN RIGHT INTO AND ALONG PIONEER RD //VONGO DR / D687 — PICK UP AND DROP OFF AT R0, TURN RIGHT INTO AND ALONG PIONEER RD //VONGO DR / D687 — PICK UP AND DROP OFF AT R0, TURN RIGHT INTO AND ALONG PIONEER RD //VONGO DR / D687 — PICK UP AND DROP OFF AT R0 // TURN RIGHT INTO AND ALONG FLAMBOYANT AVE — PICK UP AND DROP OFF EN ROUTE — PROCEED INTO AND ALONG PICK UP AND DROP OFF EN ROUTE — TURN RIGHT INTO AND ALONG PICK YR D3 // PA 24 PICK UP AND DROP OFF EN ROUTE — TURN RIGHT INTO AND ALONG PIET ELDT ST, TURN LEFT INTO AND ALONG VAN NIEKERK ST, TURN RIGHT INTO AND ALONG VENSKI DR, TURN LEFT INTO AND ALONG LEONARD ST / BERMAN RD, TURN RIGHT INTO AND ALONG SUENSKI DR, TURN LEFT INTO AND ALONG SUEN CAN DALONG WARTSKI DR— PICK UP AND DROP OFF AT SEASLOPES TURN RIGHT INTO AND ALONG WARTSKI DR— PICK UP AND CONG VENSKI DR, TURN LEFT INTO AND ALONG STURTGUESSE DR, TURN LEFT INTO AND ALONG FUR AVE 2 — 26 TURN LEFT INTO AND ALONG STURTGUESSE DR, TURN LEFT INTO AND ALONG FUR YEA R0 DROP OFF NEXT OT MARGATE R 26, TURN LEFT INTO AND ALONG STURTGUESSE DR, TURN LEFT INTO AND ALONG FI HAPPINESS — OR TURN RIGHT INTO AND ALONG JENKINS, PROCEED TO CAMPBELL RD 127 -2, PROCEED TO SEAVIEW RD 67 - 24, TURN RIGHT INTO AND ALONG VALLEY RD, TURN OFF NEXT TO SHOPRITE — TURN RIGHT INTO AND ALONG R620, TURN LEFT INTO SHOPRITE — TURN RIGHT INTO AND ALONG R620, TURN LEFT INTO
	RETURN ROUTE	<u>-</u>	
12.8		MALAKHE TOWNSHIP GENERALLY ALONG 33 - 1.5 GAMALAKHE TO SOUTH COAST MA	
12.0	FORWARD ROU		
	FROM APPROVE ROAD, AT THE 1 ALONG P200, TU PICK UP AND DE	ED TAXI RANK IN GAMALAKHE, TURN LEFT 'RAFFIC CIRCLE, YIELD LEFT, PROCEED IN JRN RIGHT INTO AND ALONG P55, PROCEE ROP OFF NEXT TO SOUTH COAST TOYOTA	NTO AND ALONG RAY NKONYENI ROAD, PROCEED INTO AND ALONG RAY NKONYENI TO AND ALONG D2125 WHICH BECOMES P482, PROCEED WITH P482, TURN LEFT INTO AND D WITH P55, TURN RIGHT ONTO ROUND ABOUT, TURN LEFT TO SOUTH COAST TOYOTA — — RETURN AND TURN LEFT ONTO ROUND — ABOUT, TURN RIGHT INTO AND ALONG P55, P OFF ZONE — PICK UP AND DROP OFF AT SOUTH COAST MALL.
	RETURN JOURN		
12.9		MALAKHE TOWNSHIP GENERALLY ALONG 82 - 1.6 GAMALAKHE TO SHELLY BEACH	THE FORWARD ROUTE IN REVERSE.
12.3	FORWARD JOUI		
	FROM APPROVE AT TRAFFIC, CIF ALONG R620 — ZONE.	ED TAXI RANK IN GAMALAKHE TOWNSHIP, RCLE YIELD LEFT, PROCEED TO D2125 WHI PICK UP AND DROP OFF NEXT TO ST MICH	TURN LEFT INTO AND ALONG RAY NKONYENI ROAD PROCEED WITH RAY NKONYENI ROAD, CH BECOMES P482, PROCEED WITH P482, CROSS P200 ONTO D202, TURN LEFT INTO AND AEL'S — ON — SEA, ABRIE SPIES, ESKOM AND AT SHELLY BEACH PICK UP AND DROP OFF
	RETURN JOURN		
	RETURN TO GA	MALAKHE TOWNSHIP GENERALLY FOLLOV	ING THE FORWARD ROUTE IN REVERSE.

1		transport	
NE		transport	GAZETTE
Sh		Department:	LGKZNG49-2023-MAR
		Transport <b>Province of KwaZulu-Natal</b>	REGION: ALL
	and a state		
12.10	KZPRERC27406	31 - 1.7 GAMALAKHE TO EXT 3, 7 & 8	
	FORWARD JOUR	RNEY	
	TRAFFIC CIRCLI PROCEED WITH LEFT INTO AND AVE, TURN LEFT FLAMBOYANT A CROSS WINGAT	E YIELD LEFT, PROCEED INTO AND ALON P200, TURN LEFT INTO AND ALONG BOB ALONG WARTSKI DR / ROOSEVELDT ST- T INTO AND ALONG ALEXANDER AVENUE VE, AZALEA ST 9, 93, BAUHANIA AVE 15, 1 'E AVE, PROCEED TO QUARRY RD — PICH	FINTO AND ALONG RAY NKONYENI ROAD, PROCEED WITH RAY NKONYENI ROAD, AT G D2125 WHICH BECOMES P482, PROCEED WITH P482, TURN RIGHT INTO AND ALONG P200, BY LOCK, PROCEED TO SHEPSTONE AVENUE - PICK UP AND DROP OFF EN ROUTE — TURN – PICK UP AND DROP OFF EN ROUTE — TURN RIGHT INTO AND ALONG TEDDER / JELLICOE TURN RIGHT INTO AND ALONG WINGATE AVENUE, TURN RIGHT INTO AND ALONG URN LEFT INTO AND ALONG FIR AVE 10, TURN RIGHT INTO AND ALONG BAUHANIA AVE 45, C UP AND DROP OFF EN ROUTE — TURN RIGHT INTO AND ALONG BAUHANIA AVE 45, C UP AND DROP OFF EN ROUTE — TURN LEFT TO KWAMASINENGE / EXTENSION 8.
	RETURN ROUTE	i	
		MALAKHE TOWNSHIP GENERALLY ALONG	THE FORWARD ROUTE IN REVERSE.
12.11	KZPRERC27407	78 - 1.1 GAMALAKHE TO MARGATE	
	FORWARD ROU	TE	
	THE TRAFFIC CI BUSHYVALE RD ROUTE TURN LE LEFT INTO AND PROCEED WITH	RCLE YIELD LEFT, PROCEED INTO AND A , TURN LEFT INTO AND ALONG BOBBY LC EFT INTO AND ALONG LOUIS BOTHA AVE, ALONG TEDDER AVE, TURN RIGHT INTO. WARTSKI DR PICK UP AND DROP OFF NE	, TURN LEFT INTO AND ALONG RAY NKONYENI RD, PROCEED WITH RAY NKONYENI RD, AT LONG D2125 WHICH BECOMES P482, PROCEED WITH P482, TURN RIGHT INTO AND ALONG CK, TURN RIGHT INTO AND ALONG TEDDER AVE AND BACK PICK UP AND DROP OFF EN TURN RIGHT INTO AND ALONG BOBBY LOCK, TURN RIGHT INTO AND ALONG LINKS RD, TURN AND ALONG ROOSEVELDT ST, PASS SEASLOPE PICK UP AND DROP OFF AT SEASLOPE XXT TO MARGATE HOSPITAL AND SHOPRITE CHECKERS - TURN RIGHT INTO AND ALONG XX N PAY TURN LEFT INTO MARGATE / EMOYENI TAXI RANK.
	RETURN JOURN	IEY	
	RETURN TO GAI	MALAKHE TOWNSHIP GENERALLY ALONG	THE FORWARD ROUTE IN REVERSE.
12.12	KZPRERC27408	27 - 1.2 GAMALAKHE TO PORT SHEPSTON	E / SHELLY BEACH
	FORWARD ROU	TE	
	WITH R620 PICK OFF NEXT TO PO TURN LEFT INTO SHEPSTONE JU	( UP AND DROP OFF ALONG R620 TURN R ORT SHEPSTONE HIGH SCHOOL, PORT S O AND ALONG REYNOLDT ST, TURN LEFT NIOR / SENIOR PRIMARY, SUID NATAL HIC	ST MICHAEL'S USING KNOX GORE RD, TURN LEFT INTO AND ALONG MARINE DR, PROCEED IGHT INTO AND ALONG R102, TURN LEFT INTO AND ALONG BAZLEY ST PICK UP AND DROP HEPSTONE HOSPITAL, HIBISCUS HOSPITAL, TURN RIGHT INTO AND ALONG CONNOR ST, INTO AND ALONG DENNIS SHEPSTONE ST PICK UP AND DROP OFF NEXT TO PORT HI SCHOOL RETURN AND TURN LEFT INTO AND ALONG RYDER ST PICK UP AND DROP OFF O AND ALONG ESCOMBE ST / NELSON MANDELA DR, TURN RIGHT INTO PORT SHEPSTONE
	RETURN JOURN	IEY	
		MALAKHE TOWNSHIP GENERALLY ALONG	
12.13	KZPRERC27408	76 - 1.3 GAMALAKHE TO PORT SHEPSTON	E
	FORWARD ROU	TE	
	EMQOLOMBENI INTO AND ALON LEFT INTO AND	, NSANGWINI, MADLALA, OKHALWENI, THA IG L1025 AND BACK TO D916, AT THE TRA	IT INTO AND ALONG RAY NKONYENI RD, ( D916) PICK UP AND DROP OFF AT LNKULU, FENI, QINABOUT, MSIKABA, RETURN AND PROCEED INTO AND ALONG D916, TURN LEFT FFIC CIRCLE YIELD LEFT, PROCEED INTO AND ALONG D2125, WHICH BECOMES P482, TURN ROUTE TURN RIGHT INTO AND ALONG N2, TURN LEFT INTO AND ALONG MAIN HARDING RD
	RETURN JOURN	IEY	
	RETURN TO GAI	MALAKHE TOWNSHIP GENERALLY ALONG	THE FORWARD ROUTE IN REVERSE.
12.14	KZPRERC27409	25 - 1.4 GAMALAKHE TO PORT SHEPSTON	E
	FORWARD ROU	TE	
	PROCEED TO D ROUTE PROCEE HLANGANANI PR LEFT INTO AND NEXT TO JAI HIM BACK PICK UP A AND ALONG DEI	2125 WHICH BECOMES P482, PROCEED T ED WITH BUSHYVALE RD, TURN LEFT INTO RIMARY / MERLEWOOD PRE- PRIMARY, M ALONG UMZIMKHULU SUGAR MILL RD (P- VD AND PORT SHEPSTONE SECONDARY I NND DROP OFF NEXT TO PORT SHEPSTOI NNIS SHEPSTONE ST - PICK UP AND DRO	TINTO AND ALONG RAY NKONYENI RD (D916), AT THE TRAFFIC CIRCLE YIELD LEFT, O LAMALIA, TURN LEFT INTO AND ALONG BUSHYVALE RD PICK UP AND DROP OFF EN O AND ALONG N2 AND BACK PICK UP AND DROP OFF NEXT TO MERLEWOOD SECONDARY, ARBURG SECONDARY, MARBURG PRIMARY, RA ENGAR PRIMARY, JAI HIND PRIMARY TURN 164), TURN RIGHT INTO AND ALONG PELICAN / ALBERSVILLE RD PICK UP AND DROP OFF PROCEED WITH ALBERSVILLE RD, TURN RIGHT INTO AND ALONG MBANGO VALLEY RD AND VE PRIMARY - TURN RIGHT INTO AND ALONG MEMORIAL / REYNOLDT ST, TURN RIGHT INTO P OFF NEXT TO PORT SHEPSTONE JUNIOR / SENIOR PRIMARY, SUID - NATAL HIGH SCHOOL – ROCEED INTO PORT SHEPSTONE TAXI RANK.
	RETURN JOURN	IEY	
	RETURN TO GAI	MALAKHE TOWNSHIP GENERALLY ALONG	THE FORWARD ROUTE IN REVERSE.

×	<b>1</b>			• • <b></b> -
M		transport		GAZETTE
- Gh		Department:		LGKZNG49-2023-MAR
		Transport <b>Province of KwaZulu-Natal</b>		REGION: ALL
	AKUME SAM	Province of Kwazulu-Natai		
12.15	KZPRERC274097	74 - 1, 5 GAMALAKHE TO MARGATE / IZOTS	SHA / IVUNGU /ST MICHAELS / SHELLY BEACH	
	FORWARD ROU	TE		
	NSANGWINI, QIN AT MSIKABA, TU ONTO D21251 / F ALONG R620 / M ALONG P196 PIC SHELLY BEACH INTO AND ALON CHECKERS, MAI TURN RIGHT ON	JABOUT, ESIGEDLENI, KWAXABA, KWAMA IRN RIGHT ONTO P55, TURN RIGHT ONTO 4482, TURN LEFT ONTO P200 PICK UP ANI ARINE DR, OR ALTERNATIVELY FROM LZ X UP AND DROP OFF EN ROUTE TURN RI PICK UP AND DROP OFF OPPOSITE ESKC G UPLANDS / ERASMUS RD PICK UP AND RGATE PRIVATE HOSPITAL - PROCEED OI	DLALA USING D916, RETURN AND TURN LEFT R620, PROCEED TO MARGATE / EXT 3, 7 & 8 C ) DROP OFF EN ROUTE TURN RIGHT ONTO R3 DTSHA PROCEED WITH P200, TURN RIGHT IN GHT ONTO R102, TURN LEFT ONTO R620 – PIC M, SURF BAY, ST MICHAEL'S, LVUNGU, MANA DROP OFF OPPOSITE OLD PRICE AND PRIDE, ITO WARTSKI / LAWENSKI DR - TURN LEFT OT	39 / P55 / LZOTSHA RD, TURN RIGHT INTO AND TO AND ALONG N2, TURN LEFT INTO AND CK UP AND DROP OFF EN ROUTE PROCEED TO BA TURN LEFT ONTO MARINE DR, TURN RIGHT
	RETURN JOURN	EY		
	RETURN TO GAI D2125 AND D916		THE FORWARD ROUTE IN REVERSE USING M	/AINLY R620, R102, P196, P200 AND P482 /
12.16	KZPRERC274136	66 - 1.1 GAMALAKHE TO PORT SHEPSTON	E	
	FORWARD JOUF	RNEY		
	TRAFFIC CIRCLE TURN RIGHT INT L 1025, RETURN UP AND DROP C SKOGHEIM — TI DROP OFF NEXT TURN RIGHT INT WATTLE DR, TU ALONG DEEP V/	E, YIELD LEFT, PROCEED INTO AND ALON TO AND ALONG RAY NKONYENI ROAD, TU AND TURN LEFT INTO AND ALONG 02125 OFF NEXT TO IZOTSHA PRIMARY — PROCE JRN LEFT INTO AND ALONG N2 — PICK UF TO HLANGANANI PRIMARY — RETURN T TO AND ALONG PINE ST — PICK UP AND D RN LEFT INTO AND ALONG PALM DR, N2, I ALE RD — PICK UP AND DROP OFF NEXT T - PICK UP AND DROP OFF NEXT T - PICK UP AND DROP OFF NEXT T	D2125 OR ALTERNATIVELY, FROM APPROVI RIGHT INTO AND ALONG 11025 — PICK UP WHICH BECOMES P482, PROCEED WITH P48 ED WITH P200 — PICK UP AND DROP OFF AL AND DROP OFF NEXT TO MERLEWOOD SEC N2 AND TURN LEFT INTO AND ALONG PALM	AND DROP OFF EN ROUTE — PROCEED WITH 2, TURN LEFT INTO AND ALONG P200 — PICK ONG P200 EG IZOTSHA, EMNQAMULEZWENI, ONDARY — PROCEED WITH N2 — PICK UP AND 1 DR. TURN LEFT INTO AND ALONG WATTLE DR, ND MERLEWOOD PRE-PRIMARY — RETURN TO 9 OFF EN ROUTE — TURN LEFT INTO AND URN LEFT INTO AND ALONG N2, P196 (MAIN
	RETURN JOURN	EY		
	RD TURN RIGHT OFF NEXT TO HI ALONG PINE ST ALONG WATTLE ALONG P200, TU LL 025 PICK UP AND DROP OFF	INTO AND ALONG N2 — PICK UP AND DR LANGANANI PRIMARY — RETURN INTO AN — PICK UP AND DROP OFF NEXT TO MER DR, PALM DR, N2, AT MARBURG TURN RI JRN RIGHT INTO AND ALONG P482, PROCI AND DROP OFF ALONG 1.41025 — RETURI	DP OFF NEXT TO MERLEWOOD SECONDARY ID ALONG N2, TURN LEFT INTO AND ALONG P EWOOD PRIMARY AND MERLEWOOD PRE GHT INTO AND ALONG P200 — PICK UP AND D EED TO D2125 / RAY NKONYENI ROAD, TURN R AND TURN RIGHT INTO AND ALONG D916, T	RIGHT INTO AND ALONG P196 (MAIN HARDING — PROCEED WITH N2 — PICK UP AND DROP VALM DR, WATTLE OR, TURN RIGHT INTO AND PRIMARY, RETURN AND TURN LEFT INTO AND PROPORT ALONG P200 — PROCEED INTO AND RIGHT INTO AND ALONG LL 025, PROCEED WITH URN LEFT INTO AND ALONG LD 089 — PICK UP AND ALONG A2413, A2410, A2409, A2408, A2407
12.17	KZPRERC27413	66/1 - 1.1 GAMALAKHE TO PORT SHEPSTO	NE	
	ALTERNATE RO	UTE 1		
	CRESTON COLL TURN RIGHT INT RETURN INTO A AND ALONG DEI SHEPSTONE ST LEFT INTO AND	EGE — PICK UP AND DROP OFF ALONG D TO AND ALONG RI 02, TURN LEFT INTO AN ND ALONG BAZLEY ST — TURN RIGHT INT VNIS SHEPSTONE ST — PICK UP AND DRC , TURN LEFT INTO AND ALONG VOORTREI	P OFF NEXT TO PORT SHEPSTONE JUNIOR / KKER ST — PICK UP AND DROP NEXT TO SUID	DR PICK UP AND DROP OFF ALONG R620 —
	RETURN JOURN	EY		
		MALAKHE TOWNSHIP GENERALLY ALONG		
12.18	KZPRERC27413	66/2 - 1.1 GAMALAKHE TO PORT SHEPSTO	NE	
	ALTERNATE RO			
	WHITE CITY — F EN ROUTE — RE HIND AND PORT	PICK UP AND DROP OFF NEXT TO COVENA ETURN TO WHITE CITY, CROSS P464 AND	NT CHURCH — PROCEED INTO AND ALONG S JOIN PELICAN ST, TURN RIGHT ONTO ALBERS VITH ALBERSVILLE RD, TURN LEFT INTO AND	ROCEED INTO AND ALONG P464, PROCEED TO STRELITZIARD ST — PICK UP AND DROP OFF SVILLE RD — PICK UP AND DROP OFF NEXT JAI ALONG MEMORIAL / REYNOLDT ST, TURN
	OR			
	ALTERNATIVELY	1		
	PICK UP AND DF	ROP OFF EN ROUTE - PROCEED WITH DL	DUTE AS PER 1.1 ABOVE UP TO SKOGHEIM, TI 014 AND TURN RIGHT INTO AND ALONG N2 IG SLIPWAY ST, TURN RIGHT INTO PORT SHE	- PICK UP AND DROP OFF EN ROUTE - TURN
	RETURN JOURN	EY		
	RETURN TO GAI	MALAKHE TOWNSHIP GENERALLY ALONG	THE FORWARD ROUTE IN REVERSE.	
	-			

X	V			
		transport		GAZETTE
Q2		Department:		LGKZNG49-2023-MAR
		Transport		REGION: ALL
	ANALKUNE SALAE	Province of KwaZulu-Natal		REGION. ALL
12.19	KZPRERC27413	66/3 - 1.1 GAMALAKHE TO PORT SHEPSTONE	1	
	ALTERNATE RO	UTE 3		
	TURN RIGHT IN TO SOUTH COA LEFT INTO AND TURN LEFT IN NEXT TO RADIO	ST TOYOTA — RETURN ONTO ROUND — ABO ALONG R620, TURN LEFT INTO AND ALONG TO AND ALONG ENTERPROSE / LALA RD, TU SUNNY SOUTH, UGU MUNICIPALITY DISAST ELL DR, PROCEED INTO AND ALONG DENNIS	IND ABOUT, TURN LEFT ONTO SOUTH CO DUT, TURN RIGHT INTO AND ALONG P55 UMDONI ST / HAAKON ST / SANDDUNE LN A IRN RIGHT INTO AND ALONG RANGE RD, LA ER MANAGEMENT CENTRE PROCEED WI	AST TOYOTA — PICK UP AND DROP OFF NEXT PICK UP AND DROP OFF EN ROUTE — TURN ND BACK PICK UP AND DROP OFFEN ROUTE LA RD, ALESUND RD PICK UP AND DROP OFF TH N2, TURN LEFT INTO AND ALONG QUARRY
	OR			
	ALTERNATIVEL	1		
	OFF ALONG LL ( N2 — PICK UP A		ROCEED WITH P55 AND TURN LEFT INTO AN O AND ALONG MAIN HARDING RD — PICK UF	TO AND ALONG LL 025 — PICK UP AND DROP ND ALONG P200, TURN RIGHT INTO AND ALONG P AND DROP OFF ALONG P 196, TURN LEFT
	RETURN JOURN	EY		
	FROM APPROVE	ED TAXI RANK IN PORT SHEPSTONE RETURN	N TO GAMALAKHE TOWNSHIP GENERALLY A	ALONG THE FORWARD ROUTE IN REVERSE.
12.20	KZPRERC27413	66/4 - 1.1 GAMALAKHE TO PORT SHEPSTONE	1	
	ALTERNATE RO	UTE 4		
	INTO AND ALON AND DROP OFF AND ALONG SE. INTO AND ALON INTO AND ALON AND ALONG MK INTO AND ALON R102, TURN RIG PICK UP AND DF PICK UP AND DF	G ROBIN RD / STRELITZIA RD / JACARANDA ALONG R620 - TURN LEFT INTO AND ALONG WAARD LN 57, KING HARON RD 5, R620, R102 G ABINGDON ST — PICK UP AND DROP OFF G OLD DURBAN RD OR MGAZI AVENUE, PRC HUHLWA RD / MDONI RD, TURN RIGHT INTO G COMMERCIAL RD, PROCEED AND TURN L HT INTO AND ALONG AIKEN ST — PICK UP A 30P OFF ALONG P464 — PROCEED WITH P44	RD, PROCEED INTO AND ALONG STOTT ST, LENA RD / HARRISON DR, TURN LEFT INTO 2—PICK UP AND DROP OFF NEXT TO PORT NEXT TO SPAR SUPERMARKET AND ALONG ICEED TO PARK RD OR TURN LEFT INTO AN AND ALONG RETHMAN DR, R102 OR FROM EFT INTO AND ALONG R102 — PICK UP AND ND DROP OFF ALONG AIKEN ST — TURN RI 4, TURN LEFT ONTO PELICAN ST, TURN RI	DROP OFF ALONG R102 — PROCEED WITH IGHT INTO AND ALONG SHOOTER'S HILL —
	RETURN JOURN	EY		
		EPSTONE TAXI RANK RETURN TO GAMALAK		RWARD ROUTE IN REVERSE.
12.21		66/5 - 1.1 GAMALAKHE TO PORT SHEPSTONE		
	PROCEED WITH P196, TURN LEF TURN LEFT INTO ALONG CRESCE	ED TAXI RANK IN GAMALAKHE TOWNSHIP, F0 P55, TURN LEFT INTO AND ALONG R61, EXI T INTO AND ALONG PROTEA ST, CROSS P46 D AND ALONG OCEAN VIEW TO RA ENGAR P NT ST, CROSS P464, TURN LEFT INTO AND /	T FREEWAY AT MARBURG, TURN LEFT INTC 14, PROCEED INTO AND ALONG DAIRY ST, T RIMARY — PICK UP AND DROP OFF EN ROL ALONG DEEP VALE RD / ANDREASON ST —	) AND ALONG N2, TURN LEFT INTO AND ALONG URN RIGHT INTO AND ALONG FRIESLAND DR,
	RETURN JOURN	EY		
10.00		MALAKHE TOWNSHIP GENERALLY ALONG TH	HE FORWARD ROUTE IN REVERSE.	
12.22		93 - 1.4 GAMALAKHE TO MARGATE		
	ALTERNATE RO			
	FORWARD JOUR	INEY		
	TURN LEFT INTO KWAMADLALA – INTO AND ALON ALONG R620, TL TO PAVILLION A FROM APPROVE BUCKINGHAM R LONG BEACH S <sup>T</sup> RANK.	G L1025 — PICK UP AND DROP OFF EN ROU JRN LEFT INTO AND ALONG MARINE DR — T ND MARGATE POLICE STATION — TURN LEF ED TAXI RANK IN GAMALAKHE, FOLLOW ROU D, TURN LEFT INTO AND ALONG MITCHELL / T, TURN RIGHT INTO AND ALONG R620 — PIC	FF AT GUGULETHU, SANGWENI, OKHALWEI D8, A2409, A2410 AND A2413, RETURN AND F TE PROCEED AND TURN RIGHT INTO AND A URN RIGHT INTO AND ALONG UPLANDS / EF TINTO AND ALONG R620, TURN LEFT INTO ITE AS PER 1.4 ABOVE UP TO P55 (SOUTH C GREY / QUEEN ST, TURN RIGHT INTO AND	NI, ENSANGWINI, EMOOLOMBENI, AND PROCEED INTO AND ALONG D916, TURN LEFT LONG P55, R620 PICK UP AND DROP OFF RASMUS ST— PICK UP AND DROP OFF NEXT EMOYENI TAXI RANK OR ALTERNATIVELY JOAST MALL ), TURN RIGHT INTO AND ALONG
	RETURN JOURN	EY		
	RETURN TO GAI	MALAKHE GENERALLY ALONG THE FORWAF	D ROUTE IN REVERSE.	

		transport		GAZETTE
		Transport Province of KwaZulu-Natal		REGION: ALL
	Standard Street			
12.23		93/2 - 1.4 GAMALAKHE TO MARGATE		
	ALTERNATE RO			
	FORWARD JOUR	RNEY		
	FROM APPROVED TAXI RANK IN GAMALAKHE, FOLLOW ROUTE AS PER ROUTE 1.4 ABOVE UP TO LAMALIA, TURN RIGHT INTO AND ALONG POO, TURN LEFT INTO AND ALONG GATE AVE, TURN RIGHT INTO AND ALONG ALEXANDER AVE, TURN RIGHT INTO AND ALONG GATE AVE, TURN RIGHT INTO AND ALONG PETER RO, TURN RIGHT INTO AND ALONG GATE AVE, TURN RIGHT INTO AND ALONG PETER RO, TURN RIGHT INTO AND ALONG GATE AVE, TURN RIGHT INTO AND ALONG PETER RO, TURN RIGHT INTO AND ALONG FREDERICK RD 79, 49, 26, TURN LEFT INTO AND ALONG VAN RIEBEECK ST 51, 94, TURN AND ALONG BONZAIER ST 20, TURN RIGHT INTO AND ALONG FEDERICK RD 79, 49, 26, TURN LEFT INTO AND ALONG VAN RIEBEECK ST 51, 94, TURN LEFT INTO AND ALONG DUIS BOTHA 8 TO LEONARD RD 53, TURN LEFT INTO AND ALONG SHEPSTONE AVE — PICK UP AND DROP OFF NEXT TO SEASLOPE, MARGATE SPORT'S SCHOOL TURN LEFT INTO AND ALONG LAWENSKI DR, TURN RIGHT INTO AND ALONG O'RELLY RD, TURN LEFT INTO AND ALONG BROWN'S RD, AND BORO FF NEXT TO AND ALONG KRUGER RD, TURN LEFT INTO AND ALONG BROWN'S RD, AND BACK TURN RIGHT INTO AND ALONG KRUGER RD, TURN LEFT INTO AND ALONG BROWN'S RD, AND BACK TURN RIGHT INTO AND ALONG HARCOURT ST, TURN RIGHT INTO AND ALONG CHEILY RD, TURN RIGHT INTO AND ALONG TEYNS RD, PROCEED TO MOURANTE RD, TURN RIGHT INTO AND ALONG HARCOURT ST, TURN RIGHT INTO AND ALONG CHEILY RD, TURN RIGHT INTO AND ALONG TURN RIGHT INTO AND ALONG PROVENT ST, TURN RIGHT INTO AND ALONG STEYNS RD, PROCEED TO MOURANTE RD, TURN RIGHT INTO AND ALONG WINDSOR AVE 1 TO ELGIN PL. CARILSE CRESC, TURN RIGHT INTO AND ALONG TURNSULL RD — PICK UP AND DROP OFF EN ROUTE — CROSS R620 AND JOIN NATIONAL RD 197, 185 TO MARINE DR 164, TURN VELY TURN LEFT INTO AND ALONG HOMESTEAD RD, TURN LEFT INTO AND ALONG ASTOR LN 29, RIDGE RD 9, 1, TURN LEFT INTO AND ALONG CHURCHILL RD 60, TURN LEFT INTO AND ALONG ERASMUS RD 5, 45, TURN LEFT INTO AND ALONG REASON RD 5, 45, TURN LEFT INTO AND ALONG REASON RD 5, 45, TURN LEFT INTO AND ALONG REASON RD 5, 45, TURN LEFT INTO AND ALONG REASON RD 5, 45, TURN LEFT INTO AND ALONG REASON RD 5, 45, TURN LEFT INTO AND ALONG R			
	RETURN ROUTE			
12.24		MALAKHE GENERALLY ALONG THE FORM 93/3 - 1.4 GAMALAKHE TO MARGATE	IARD ROUTE IN REVERSE.	
12.24				
	ALTERNATE RO			
	FROM APPROVE INTO AND ALON PROCEED WITH LOCK, TURN LEOK, TURN LEO ONTO QUARRY R620 — PICK UF UPLANDS / ERA PICK UP AND DF RETURN JOURN	ED TAXI RANK IN GAMALAKHE, FOLLOW F G P520, TURN RIGHT INTO AND ALONG D MZOBE RD, TURN LEFT INTO AND ALONG FT ONTO LINKS RD / TEDDER AVE, PROCI RD — PICK UP AND DROP OFF AT EXTEN AND DROP OFF ALONG R620 - TURN LEF SMUS RD — PICK UP AND DROP OFF NEX ROP OFF NEXT TO PICK N PAY — TURN LI IEY	337, PROCEED TO MZOBE RD — PICK UP AND a D337 / P520, TURN RIGHT INTO AND ALONG EED AND TURN LEFT ONTO ALEXANDER AVE, SION 8 — RETURN AND TURN LEFT INTO AND FT INTO AND ALONG MARINE DR— PICK UP AN IT TO PAVILLION AND MARGATE POLICE STAT	P200, TURN LEFT INTO AND ALONG BOBBY TURN RIGHT ONTO WINGATE AVE, TURN LEFT ALONG SEASLOPE RD, TURN RIGHT ONTO ND DROP OFF EN ROUTE — TURN RIGHT ONTO 10N — TURN LEFT INTO AND ALONG R620 —
12.25	KZPRERC27424	93/4 - 1.4 GAMALAKHE TO MARGATE		
	ALTERNATE ROUTE 5			
	FORWARD JOUR	RNEY		
	FROM GAMALAKHE TAXI RANK, FOLLOW ROUTE AS PER 1.4 UP TO LAMALIA, TURN RIGHT ONTO AND ALONG P200, PICK UP AND DROP OFF NEX LUSTRE PLATING, EZINSIMBINI, AND CHRISTIAN COLLEGE TURN LEFT INTO AND ALONG PIONEER RD / TOMLEY RD / KEMBLE RD, PROCEED TO PIONEER RD, TURN LEFT INTO AND ALONG JULIA RD, TURN RIGHT INTO AND ALONG CHARLES ADAMS RD, TURN LEFT INTO AND ALONG JOHN CRANE RD, TURN LEFT INTO AND ALONG CAPTAIN DAVIES RD, TURN RIGHT INTO AND ALONG HALSTERD RD, TURN LEFT INTO AND ALONG SETTLERS RD, RETURN TO CAPTAIN DAVIES RD, TURN RIGHT INTO AND ALONG JOHN CAVE RD — PICK UP AND DROP OFF EN ROUTE — PROCE TO CHIDDINGSTONE RD, RETURN TO PIONEER RD, TURN LEFT INTO AND ALONG P35 - PICK UP AND DROP OFF EN ROUTE - PROCEED AND TURI RIGHT INTO AND ALONG P200, TURN LEFT INTO AND ALONG R620 / MARINE DR. PROCEED TO MARGATE TAXI RANK.			
	RETURN JOURNEY			
		MALAKHE GENERALLY ALONG THE FORM		
12.26		91 - 1.2 GAMALAKHE TO PORT SHEPSTON	IE	
	FORWARD JOUR			
	ROUTE PROCEE AND ALONG QU AND DROP OFF FREEWAY AT M TURN RIGHT INT ALONG WINGAT AND DROP OFF MIDDLE SCHOO WARTSKI DR — OFF NEXT TO M ROUTE – TURN OFF NEXT TO S — PROCEED WI AND DROP OFF	ED TO MZOBE RD, TURN LEFT INTO AND A ARRY RD (EXTENSION 8) — PICK UP ANE EN ROUTE — RETURN AND PROCEED W ARBURG, TURN LEFT INTO AND ALONG N FO PORT SHEPSTONE TAXI RANK OR ALT E AVENUE, TURN LEFT INTO AND ALONG EN ROUTE — TURN LEFT INTO AND ALONG L — TURN LEFT INTO AND ALONG LOUIS PICK UP AND DROP OFF NEXT TO SEASI ARGATE POLICE STATION AND PAULLIOI I RIGHT INTO AND ALONG RE20 — PICK U OUTH COAST TOYOTA — RETURN AND TI TH P55, TURN LEFT INTO AND ALONG R6: NEXT TO PICK N PAY — TURN LEFT INTO	LONG D337, P520, P200, TURN RIGHT INTO AN D ROP OFF EN ROUTE — RETURN AND TURN TH QUARRY RD, TURN LEFT INTO AND ALONG 2, P196 — PICK UP AND DROP OFF ALONG P1 ERNATIVELY FOLLOW ROUTE AS PER 1.2 ABG ALEXANDER AVENUE, TURN RIGHT INTO AND NG ROOSEVELDT ST / CHRISTOPHER ST / LIOI BOTHA AVENUE, TURN RIGHT INTO AND ALOI DPE, MARGATE HOSPITAL, CHECKERS — PRC N TURN LEFT INTO AND ALONG UPLANDS RI P AND DROP OFF ALONG R620 — TURN LEFT JRN RIGHT INTO AND ALONG P55 — PICK UP AND ALONG AIKEN ST — PICK UP AND DROP OFF ALONG R64 ST — PICK UP AND DROP	NG WARTSKI / LAWENSKI DR, PROCEED WITH DCEED TO ERASMUS ST — PICK UP AND DROP D, MARINE DR— PICK UP AND DROP OFF EN INTO AND ALONG P55 — PICK UP AND DROP AND DROP OFF NEXT TO SOUTH COAST MALL TURN RIGHT INTO AND ALONG R102 — PICK UP

		<b>transport</b> Department: Transport		GAZETTE LGKZNG49-2023-MAR	
	ANNUAL SALE	Province of KwaZulu-Natal		REGION: ALL	
12.27	KZPRERC274273	88 - 1.3 GAMALAKHE TO PORT SHEPSTONE			
	FORWARD JOUF	RNEY			
	PROCEED TO D AVENUE / QUAR JOIN R61, EXIT F —TURN LEFT IN GAMALAKHE, FC ALONG ALEXAN AVENUE —TURN / WARTSKI DR— DROP OFF NEXI SHOPRITE, PRIC DR — TURN RIG TRADE DEPOT, I ALONG P55, TUF RETURN AND TL PROCEED WITH INTO AND ALON BAZLEY ST — PI DENNIS SHEPSI	RY RD — PICK UP AND DROP OFF AT EXTE REEWAY AT MARBURG, TURN LEFT INTO A TO AND ALONG SLIPWAY RD TURN RIGHT I DLLOW ROUTE AS PER 1.3 ABOVE UP TO QL DER AVENUE, TURN RIGHT INTO AND ALON I RIGHT INTO AND ALONG LINKS RD, TURN PICK UP AND DROP OFF AT SEASLOPE / M. TO MARGATE POLICE STATION / PAVILION E AND PRIDE — TURN LEFT INTO AND ALO HT INTO AND ALONG R620, PROCEED WITH 3IRD PARK, UVONGO, ST MICHAEL - ON — S IN LEFT ONTO ROUND ABOUT, PROCEED T JRN LEFT ONTO ROUND — ABOUT, TURN RI P55, TURN LEFT INTO AND ALONG R620 G BAZLEY ST — PICK UP AND BROP OFF ME CK UP AND DROP OFF ALONG BAZLEY ST -	LAMALIA, TURN RIGHT INTO AND ALONG P VISION 8 — RETURN AND TURN LEFT INTO / ND ALONG N2, TURN RIGHT INTO AND ALO NTO PORT SHEPSTONE TAXI RANK OR ALT JARRY RD, TURN RIGHT INTO AND ALONG ' G JELLICOE / TEDDER AVENUE — PICK UP LEFT INTO AND ALONG BOBBY LOCK, LOUI ARGATE HOSPITAL / CHECKERS — PROCEI — TURN LEFT INTO AND ALONG UPLANDS NG MARINE DR, PROCEED WITH MARINE D R620 PICK UP AND DROP OFF ALONG R62 SEA, ABRIE SPIES, ESKOM, SHELLY BEACH, D SOUTH COAST TOYOTA — PICK UP AND PICK UP AND DROP OFF ALONG R620 EXT TO PORT SHEPSTONE HOSPITAL — RE EXT TO PORT SHEPSTONE HOSPITAL — RE	200, TURN LEFT INTO AND ALONG WINGATE AND ALONG WINGATE AVENUE / SEASLOPE RD, NG P196 — PICK UP AND DROP OFF EN ROUTE TERNATIVELY FROM APPROVED TAXI RANK IN WINGATE AVENUE, TURN LEFT INTO AND AND DROP OFF ALONG JELICOE / TEDDER IS BOTHA AVENUE, TURN RIGHT INTO LAWENSKI ED INTO AND ALONG ERASMUS RD PICK UP AND S RD — PICK UP AND DROP OFF NEXT TO OR — PICK UP AND DROP OFF ALONG MARINE 0 IE CROSSROADS, SPAR SUPERMARKET, , PROCEED WITH R620, TURN LEFT INTO AND DROP OFF NEXT TO SOUTH COAST TOYOTA — 0 DROP OFF NEXT TO SOUTH COAST MALL — URN RIGHT INTO AND ALONG R102, TURN LEFT	
12.28	KZPRERC274283	36 - 1.4 GAMALAKHE TO MARGATE			
	FORWARD JOUF	RNEY			
	UP AND DROP C INTO AND ALON ALONG MARINE	G D202, TURN RIGHT INTO AND ALONG R62 DR— PICK UP AND DROP OFF EN ROUTE —	ND ALONG D2125, TURN LEFT INTO AND A D, PROCEED WITH R620 — PICK UP AND DF TURN RIGHT INTO AND ALONG UPLANDS	25 — PICK LONG D2125, PROCEED TO P482, PROCEED ROP OFF ALONG R620 —TURN LEFT INTO AND / ERASMUS ST PICK UP AND DROP OFF NEXT LEFT INTO AND ALONG R620 INTO MARGATE	
	RETURN JOURN	EY			
	RETURN TO GAMALAKHE TOWNSHIP GENERALLY ALONG THE FORWARD ROUTE IN REVERSE.				
12.29	KZPRERC274293	34 - 1.8 GAMALAKHE TO MARGATE BY WAY	OF PORT SHEPSTONE		
	P200 — PICK UP ONTO MARINE D P196/ MAIN HAR ONTO RYDER S' BAZLEY ST - PIC PICK UP & DROF OPPOSITE ZEBF RIGHT ONTO P5 MOTORS ETC - f SOUTH COAST N & DROP OFF AT ENKONGWENI, - RD, PROCEED C TO ALEX&ER RD COMMUTERS AT AVE 10 — PICK U FLAMBOYANT A' TURN RIGHT ON	ED TAXI RANK IN GAMALAKHE TOWNSHIP, T & DROP OFF AT IZOTSHA, EMNQAMULEZW R TO PORT SHEPSTONE) SKOGHEIM - TUR DING RD/ NELSON M&ELA DR - PICK UP & D IREET, TURN RIGHT ONTO DENNIS SHEPST K UP & DROP OFF OPPOSITE OGWINI WATT OFF OPPOSITE BATTERY CENTRE - RETUI IA, UGU REGIONAL OFFICE, NASH SERVICE 5, TURN LEFT ONTO ROUND - ABOUT, PROC OTCK UP & DROP OFF OPPOSITE SOUTH CO MALL PICK UP & DROP OFF ZONE - PICK UP SHELLY BEACH, OPPOSITE ESKOM, SURF E TURN LEFT ONTO MARINE DR PICK UP & D NTO WARTSKI/ LAWENSKI DR, TURN LEFT , TURN LEFT ONTO MARINE DR PICK UP & D NTO WARTSKI/ LAWENSKI DR, TURN LEFT , TURN GET COMMUTERS EN ROUTE — V & JNOP OFF COMMUTERS EN ROUTE WARTLE RD, FIR AVE, TURN RIGHT ONT	ENI (OR ALTERNATIVELY TURN RIGHT ONT N RIGHT ONTO N2 AT MARBURG - PICK UP ROP OFF OPPOSITE BATES, MARBURG CLI ONE/ MITCHELL DR, TURN LEFT ONTO ART ER SUPPLY, HIBISCUS & PORT SHEPSTONE NT TO BAZLEY ST, TURN RIGHT ONTO R102 STATION, MAC DONALD FARM, DAWN VIEV ZEED TO SOUTH COAST TOYOTA, BMW, HII AST TOYOTA - RETURN TO ROUND - ABOU' & DROP OFF - RETURN & TURN LEFT ONTO GAY, ST MICHAEL'S ON SEA, SPAR SUPERI ROP OFF IN MARGATE TOWN TURN RIGHT ONTO ROOSEVELDT ST, TURN RIGHT ONTO OPE RD, TURN LEFT ONTO EXTENSION 8/ (D WINGATE AVE, CROSS WINGATE AVE C TURN LEFT ONTO BAUHANIA AVE 15, TURI TO BAUHANIA AVE, TURN LEFT ONTO WIN 'TO PETER ST/ CHRISTOPHER ST/ PAUL RD/	E HOSPITAL, TURN LEFT ONTO COOLEY ST - 2, TURN LEFT ONTO R620 - PICK UP & DROP OFF W, BEACH TERMINUS, MYOLA, DR INN - TURN NO, PG GLASS, SIGNL&, MIDAS, GENERAL T, TURN RIGHT ONTO P55 - TURN LEFT ONTO D P55, TURN RIGHT ONTO MARINE DR - PICK UP MARKET, UVONGO BIRD PARK, MANABA, ONTO UPL&S RD, TURN RIGHT ONTO ERASMUS D JELLICOE/ TEDDER ST, PROCEED STRAIGHT	
12.30	KZPRERC274303	2 - 1.6 GAMALAKHE TO PORT SHEPSTONE			
	FORWARD JOUF	RNEY			
	FROM MARGATE RIGHT ONTO UP WARTSKI DRIVE AVE, TURN LEFT LEFT INTO & ALC QUARRY RD, TU AVE TURN RIGH ALONG TEDDER SEASLOPES, MA DR TURN RIGHT DROP NEXT TO CONNOR ST, TU SHEPSTONE JU	E, MARGATE - GAMALAKHE TAXI ASSOCIATI L&S / ERASMUS RD - PICK UP COMMUTERS - PICK UP & DROP OFF NEXT TO PICK N PA INTO & ALONG ALEX&ER AVE - PICK UP & I DNG QUARRY RD, PROCEED TO EXT 8 PICK RN RIGHT INTO & ALONG WINGATE AVE, TI T INTO & ALONG LOUIS BOTHA AVE, TURN AVE, TURN RIGHT INTO & ALONG ROOSEV (RGATE HOSPITAL, SHOPRITE, PROCEED T INTO & ALONG R620 - PICK UP & DROP OFF PORT SHEPSTONE HIGH SCHOOL, PORT SF	ON'S TAXIS, PICK UP PASSENGERS FROM I OPPOSITE PRICE & PRIDE, SHOPRITE, MA Y, - TURN LEFT ONTO ROOSEVELDT ST, TL DROP OFF EN ROUTE - TURN RIGHT INTO & UP & DROP OFF BEYOND / AT OR NEAR TH IRN LEFT INTO & ALONG ALEX&ER AVE, TU RIGHT INTO & ALONG BOBBY LOCK, TURN I ELDT ST, PROCEED INTO & ALONG WARTS D ERASMUS ST, TURN LEFT INTO & ALONG F ALONG R620 TURN RIGHT ONTO R102, TU IEPSTONE / HIBISCUS HOSPITAL, UGU WAT N LEFT INTO & ALONG DENNIS SHEPSTON	JRN RIGHT INTO & ALONG TEDDER/ JELLICOE & ALONG SEASLOPES / WINGATE AVE, TURN IE TESTING GROUND, RETURN STILL USING JRN RIGHT INTO & ALONG JELLICOE / TEDDER RIGHT ONTO LINKS RD, TURN LEFT INTO & KI DR PICK UP & DROP OFF NEXT TO 5 UPL&S RD TURN LEFT INTO & ALONG MARINE JRN LEFT INTO & ALONG BAZLEY ST PICK UP & TER SUPPLY - TURN RIGHT INTO & ALONG VE ST - PICK UP & DROP OFF OPPOSITE PORT E ST, TURN LEFT INTO & ALONG RYDER ST,	



#### GAZETTE LGKZNG49-2023-MAR

**REGION: ALL** 

12.31 KZPRERC2743081 - 1.6 PORT SHEPSTONE TO GAMALAKHE

RETURN JOURNEY

FROM APPROVED TAXI RANK IN PORT SHEPSTONE, PICK UP COMMUTERS HEADING TO OSLO BEACH, SHELLY BEACH, LVUNGU, MANABA, MARGATE, EXTENSION 3 & 7 & / OR GAMALAKHE TOWNSHIP, TURN LEFT INTO & ALONG ESCOMBE ST/ NELSON M&ELA DR, TURN RIGHT INTO & ALONG RYDER ST. TURN LEFT INTO & ALONG DENNIS SHEPSTONE ST, TURN RIGHT INTO & ALONG REYNOLDT ST, TURN RIGHT INTO & ALONG CONNOR ST, TURN LEFT INTO & ALONG BAZLEY ST PICK UP & DROP OFF OPPOSITE HIBISCUS / PORT SHEPSTONE HOSPITAL / PORT SHEPSTONE HIGH SCHOOL TURN RIGHT INTO & ALONG BAZLEY ST PICK UP & DROP OFF OPPOSITE HIBISCUS / PORT SHEPSTONE HOSPITAL / PORT SHEPSTONE HIGH SCHOOL TURN RIGHT INTO & ALONG SEASLOPES RD, TURN RIGHT INTO & ALONG QUARY RD TO EXTENSION 8 LOCATION OR ALTERNATIVELY FROM 1ST MANABA ROBOT PROCEED WITH R620 TO MARGATE TOWN / MARGATE EXT 3, 7 & 8 - TURN LEFT INTO & ALONG MARINE DR, TURN RIGHT INTO & ALONG UPL&S RD PICK UP & DROP OFF NEXT TO MARGATE POLICE STATION - PROCEED TO WARTSKI DR, TURN LEFT INTO & ALONG ROOSEVELDT ST PICK UP & DROP OFF EN ROUTE TURN RIGHT INTO & ALONG TEDDER AVE, TURN LEFT INTO & ALONG ALEX&ER AVE, TURN RIGHT INTO & ALONG WINGATE AVE / SEASLOPES RD TURN LEFT INTO & ALONG QUARY RD PICK UP & DROP OFF AT EXTENSION 8 LOCATION RETURN & TURN FORWARD ROUTE IN REVERSE OR PROCEED TO MANALAKHE BY TURNING RIGHT INTO & ALONG BUSHYVALE RD / P200, TURN LEFT INTO & ALONG P482, PROCEED TO D2125 D916 INTO GAMALAKHE TOWNSHIP.

1		transport		CAZETTE
2345		transport Department:		GAZETTE
		Transport		LGKZNG49-2023-MAR
	ALANSAN SALAR	Province of KwaZulu-Natal		REGION: ALL
1)	Application Nun	nber: APP0151631	2)	Gazette Number: LGKZNG49-2023-MAR
	Applicant: MR G ID NO. 69051255		4)	Applicant Address: P.O BOX 17
		IUTHUKANI TAXI ASSOCIATION (HARDING)		HARDING
	Existing Licence ID NO. NOT APF	e Holder: NOT APPLICABLE PLICABLE	6)	4680 Existing Licence Holder Address: NOT APPLICABLE
7)	Type of applicat	tion: NEW OPERATING LICENCE	8)	Operating Licence Number: NOTAVAILABLE
1	Vehicle Type: M		10)	1 X 15 (SEATED) + 0 (STANDING)
11)	Region: UGU-O	GWINI		
12.1	2100HE32019O1	0150038 - HARDING TO MATATIELE		
	LIVINGSTONE S AT N2 TURN TO	TREET UNTIL YOU APPROACH LIVINGSTONE HAW	VKINS STREET INT	ET, UPON REACHING THE INTERSECTION TURN LEFT INTO ERSECTION, TURN RIGHT INTO HAWKINS STREET LEADING TO N2, FF – LOAD ) PROCEED UNTIL YOU REACH MATATIELE TAXI RANK
12.2	2100HE61002P1	0150056 - HARDING TO CARLETONVILLE (NW)		
	LIVINGSTONE S AT N2 JOIN R56,	TREET UNTIL YOU APPROACH LIVINGSTONE /HAV	WKINS STREET INT MITH, WARDEN VIL	UPON REACHING THE INTERSECTION TURN LEFT INTO ERSECTION, TURN RIGHT INTO HAWKINS STREET LEADING TO N2 LERS, VEREENINING (DROP & PASS), JOIN M2 TO CARTONVILLE E THE SAME ROUTE.
12.3	2100HE6100G71	0150059 - HARDING TO ORKNEY		
	LIVINGSTONE S N2, AT N2 JOIN I	TREET UNTIL YOU APPROACH LIVINGSTONE / HA R56 PASS UMZIMKULU, IXOPO, RICHMOND, PIETE JRN TOWARDS BETLEHEM, PASS BETLEHEM, LAN	WKINS STREET IN RMARITZBURG (DI	UPON REACHING THE INTERSECTION TURN LEFT INTO TERSECTION, TURN RIGHT INTO HAWKINS STREET LEADING TO ROP AND PASS), JOIN THE N3 PASS HOWICK, MOOI RIVER, D AND STRAIGHT TO THE TAXI RANK IN ORKNEY AND USE THE
12.4	2100HE6100IN10	0150055 - HARDING TO RUSTENBURG		
	LIVINGSTONE S N2 JOIN R56, PA N1 NORTH GOIN	TREET UNTIL YOU APPROACH LIVINGSTONE / HA	WKINS STREET IN ITZBURG (DROP A	UPON REACHING THE INTERSECTION TURN LEFT INTO TERSECTION, TURN RIGHT INTO HAWKINS STREET LEADING N2 AT ND PASS), JOIN N3 TO JOHANNESBURG PROCEED UNTIL YOU JOIN SEED UNTIL JOINING R511 PROCEED TO N4 TO RUSTENBURG TAXI
12.5	22026D11008Z10	0052026 - HARDING TO JOHANNESBURG		
	AND JOIN ALEX/ VILLIERS, HEIDE	ANDRA ROAD INTO COMMERCIAL STREET IN PIET ELBERG, BOKSBURG, SPRUIT, ALBERTON AND JO	ERMARITZBURG,	TO N2, JOIN R56, PASS UMZIMKHULU, RICHMOND, THORNVILLE, JOIN N3 AND PASS HOWICK, MOOI RIVER, HARRISMITH, WARDEN, K STREET AND TURN RIGHT INTO DE VILLIERS IN JOHANNESBURG IRG. OFFLOAD, LOAD AND RETURN ALONG THE FORWARD ROUTE
12.6	22026D21004R1	0052004 - HARDING TAXI RANK TO DURBAN.		
	UNTIL APPROAC AND TURN TO T ROAD, TURN RIC (OFFLOAD & LO. YOU JOIN SMITH	CHING LIVINGSTONE / HAWKINS STREET INTERSE HE RIGHT (EAST) PROCEED AND TURN LEFT INTC GHT TO OLD MAIN ROAD (TE HUIS), TURN RIGHT 1 AD), (SWINTON ROAD), PROCEED TO N2 UNTIL 'Y	ECTION, TURN RIGI D JOYNER ROAD, T TO MOBENI ROAD OU JOIN SMITH ST	G THE INTERSECTION, TURN LEFT INTO LIVINGSTONE STREET HT INTO HAWKINS STREET LEADING TO N2. PROCEED ALONG N2 URN LEFT INTO PROSPECTON ROAD, TURN RIGHT TO WILCOX JOIN HIMALAYAS ROAD (PENDLEBURY ROAD), TO RANK 59A REET, WARWICK AVENUE, OLD DUTCH ROAD, CENTENARY UNTIL IL YOU REACH RANK B. OFFLOAD, LOAD AND RETURN ALONG THE
12.7	22026D22024E10	0052009 - HARDING TAXI RANK TO KOKSTAD.		
	STREET UNTIL Y PROCEED ALON	YOU APPROACH THE LIVINGSTONE / HAWKINS ST	REET INTERSECT	EACHING THE INTERSECTION, TURN LEFT INTO LIVINGSTONE ON TURN RIGHT INTO HAWKINS STREET LEADING TO N2. OVED TAXI RANK IN KOKSTAD TAXI RANK OFFLOAD, LOAD AND
12.8	22026D22026D0	0052007 - HARDING TAXI RANK TO IZINGOLWENI.		
	STREET UNTIL Y PROCEED ALON	YOU APPROACH THE LIVINGSTONE / HAWKINS ST	REET INTERSECT	EACHING THE INTERSECTION YOU TURN LEFT INTO LIVINGSTONE ON; TURN RIGHT INTO HAWKINS STREET LEADING TO N2. TO THE RIGHT INTO APPROVED TAXI RANK IN IZINGOLWENI.
12.9	22026D22026D0	0052010 - HARDING TAXI RANK TO EGUGWINI.		
	STREET UNTIL A	APPROACHING THE LIVINGSTONE / HAWKINS STR	REET INTERSECTIO	CHING THE INTERSECTION, TURN LEFT INTO LIVINGSTONE N; TURN RIGHT INTO HAWKINS STREET LEADING TO N2. E LEFT TO UMZIMKULU ROAD AND PROCEED INTO APPROVED TE IN REVERSE.
12.10	22026D22026D0	0052011 - HARDING TO KWA-JALI		
	STREET UNTIL A	APPROACHING THE LIVINGSTONE / HAWKINS STR	EET INTERSECTIC	CHING THE INTERSECTION, TURN LEFT INTO LIVINGSTONE N; AND TURN RIGHT INTO HAWKINS STREET LEADING TO N2. EFT (WE2A ROAD), PROCEED AGAIN INTO APPROVED TAXI RANK N REVERSE.

		transport	GAZETTE	
R		Department: Transport	LGKZNG49-2023-MAR	
	ANNUAL SALES	Province of KwaZulu-Natal	REGION: ALL	
12.11	FROM APPROVE	APPROACHING THE LIVINGSTONE / HA TURN LEFT (WEST) PROCEEDS INTO /	TO FIELD STREET UPON REACHING THE INTERSECTION, YOU TURN LEFT INTO LIVINGSTONE WKINS STREET INTERSECTION; TURN RIGHT INTO HAWKINS STREET LEADING TO N2. PROCE APPROVED TAXI RANK IN IKHWEZI (WEZA ROAD). OFFLOAD, LOAD AND RETURN ALONG THE	EED
12.12	22026D22026D0	0052013 - HARDING TAXI RANK TO WE2	ZA SAWMILL.	
	STREET UNTIL	YOU APPROACH THE LIVINGSTONE / H. IG N2 AND TURN LEFT (WEZA ROAD) IN	TO FIELD STREET UPON REACHING THE INTERSECTION, TURN LEFT INTO LIVINGSTONE AWKINS STREET INTERSECTION; TURN RIGHT INTO HAWKINS STREET LEADING TO N2. ITO APPROVED TAXI RANK IN SAWMILL. OFFLOAD, LOAD AND RETURN ALONG THE FORWAR	D
12.13	22026D22026D0	0052014 - HARDING TAXI RANK TO KW/	A MBOTHO.	
	STREET UNTIL A	APPROACHING THE LIVINGSTONE / HA TURN RIGHT (EAST), PROCEED INTO A	TO FIELD STREET UPON REACHING THE INTERSECTION TURN LEFT INTO LIVINGSTONE WKINS STREET INTERSECTION, TURN RIGHT INTO HAWKINS STREET LEADING TO N2. PROCE .PPROVED TAXI RANK IN KWAMBOTHO. OFFLOAD, LOAD AND RETURN ALONG THE FORWARE	
12.14	22026D22026D0	0052015 - HARDING TO SANTOMBE		
	STREET UNTIL A	APPROACHING LIVINGSTONE / HAWKIN TURN RIGHT (EAST), PROCEED INTO A	TO FIELD STREET UPON REACHING THE INTERSECTION, TURN LEFT INTO LIVINGSTONE IS STREET INTERSECTION, TURN RIGHT INTO HAWKINS STREET LEADING TO N2. PROCEED .PPROVED TAXI RANK IN SANTOMBE. OFFLOAD, LOAD AND RETURN ALONG THE FORWARD	
12.15	22026D22026D0	0052016 - HARDING TAXI RANK TO NYU	ISWA.	
	STREET UNTIL Y PROCEED ALON	YOU APPROACH THE LIVINGSTONE / H	TO FIELD STREET UPON REACHING THE INTERSECTION, YOU TURN LEFT INTO LIVINGSTONE AWKINS STREET INTERSECTION; TURN RIGHT INTO HAWKINS STREET LEADING TO N2. EED INTO APPROVED TAXI RANK IN NYUSWA. OFFLOAD, LOAD AND RETURN ALONG THE	Ē
12.16	22026D22026D0	0052017 - HARDING TO RIETVLEI		
	STREET UNTIL A ALONG N2 AND	APPROACHING THE LIVINGSTONE/HAW	TO FIELD STREET UPON REACHING THE INTERSECTION, TURN LEFT INTO LIVINGSTONE /KINS STREET INTERSECTION; TURN RIGHT INTO HAWKINS STREET LEADING TO N2. PROCEE OU JOIN R56 (MANUBER) AND TURN RIGHT AND PROCEED INTO APPROVED TAXI RANK IN FORWARD ROUTE IN REVERSE.	ED
12.17	22026D22026D0	0052018 - HARDING TO NGUNJINI		
	FROM APPROVED TAXI RANK IN HARDING TURN LEFT TO FIELD STREET UPON REACHING THE INTERSECTION, YOU TURN LEFT INTO LIVINGSTONE STREET UNTIL YOU APPROACH THE LIVINGSTONE / HAWKINS STREET INTERSECTION; TURN RIGHT INTO HAWKINS STREET LEADING TO N2. PROCEED ALONG N2 AND TURN LEFT AND PROCEED UNTIL YOU TURN TO THE RIGHT AT SINGISI ROAD AND PROCEED INTO APPROVED TAXI RANK IN NGUNGINI. OFFLOAD, LOAD AND RETURN ALONG THE FORWARD ROUTE IN REVERSE.			
12.18	22026D22026D0	0052019 - HARDING TO KWA-GQIGQA		
	UNTIL APPROAD	CHING THE LIVINGSTONE / HAWKINS S LEFT AND PROCEED ALONG BIZANA R	TO FIELD STREET UPON REACHING THE INTERSECTION, LEFT INTO LIVINGSTONE STREET TREET INTERSECTION, TURN RIGHT INTO HAWKINS STREET LEADING TO N2. AT HAWKINS OAD UNTIL YOU TURN TO THE LEFT TO KWA-GQIGQA ROAD P327 AND PROCEED INTO ALONG THE FORWARD ROUTE IN REVERSE.	
12.19	22026D22026D0	0052020 - HARDING TO KWAMACHI		
	LEFT INTO LIVIN ROAD UNTIL YO	IGSTONE STREET UNTIL YOU APPROA	ELD STREET UPON REACHING THE LIVINGSTONE / FIELD STREET INTERSECTION, YOU TURN CH THE LIVINGSTONE / HAWKINS STREET YOU TURN TO THE LEFT AND PROCEED WITH BIZA 20AD P58 AND PROCEED INTO APPROVED TAXI RANK. OFFLOAD, LOAD AND RETURN ALONG	ANA
12.20	22026D22026D0	0052021 - HARDING TO UMZIMKHULU.		
		ED TAXI RANK IN HARDING PROCEED A AND RETURN ALONG THE FORWARD	NLONG HAWKINS STREET INTO N2, JOIN R56 TO APPROVED TAXI RANK UMZIMKHULU. ROUTE IN REVERSE.	
12.21	,	0052022 - HARDING TO BIZANA.		
		PROVED TAXI RANK IN BIZANA IN THE	ONG HAWKINS STREET INTO N2, PROCEED UNTIL YOU JOIN GUNDRIFT/BIZANA, AND TURN LE EASTERN CAPE. OFFLOAD, LOAD AND RETURN ALONG THE FORWARD ROUTE FORWARD	FT
12.22	THEN TURN LEF		K IN HARDING PROCEED ALONG HAWKINS STREET INTO N2, PROCEED TOWARDS KOKSTAD LEFT INTO R61 (PHAKADE) PROCEED INTO APPROVED TAXI RANK IN FLAGSTAFF. ROUTE IN REVERSE.	
	ALTERNATIVEL	: TURN AT MAGUSHENI (R61) TOWARI	OS BIZANA, TURN LEFT AND JOIN HARDING ROAD AT THE NOMLACU TURN OFF PROCEED TO	
12.23	22026D22026D00 AND TURN LEFT FLAGSTAFF (DR	TOWARDS UMTATA AND TURN LEFT I OP OFF), PROCEED ALONG R61 TO LU	K IN HARDING PROCEED ALONG HAWKINS STREET INTO N2, PROCEED AND PASS KOKSTAD NTO R61 (PHAKADE) PROCEDD AND TURN RIGHT AT MAGUSHENI AND PROCEED TO SIKISIKI TAXI RANK. OFFLOAD, LOAD AND RETURN ALONG THE FORWARD ROUTE IN REVERS S BIZANA, TURN LEFT AND JOIN HARDING ROAD AT THE NOMLACU TURN OFF AND PROCEED	
12.24		0052029 - FROM THUTHUKANI (HARDIN ENGERS EN ROUTE.	G) TAXI RANK TO POINTS WITHIN THE PROVINCE OF KZN ONLY. NO PICKING UP OR SETTING	i
12.25		0052006 - HARDING TO PORT SHEPSTO	DNE	$\neg$
	UNTIL APPROAC ALONG N2, TUR	CHING THE LIVINGSTONE / HAWKINS S	IELD STREET UPON REACHING THE INTERSECTION, TURN LEFT INTO LIVINGSTONE STREET TREET INTERSECTION, AND TURN RIGHT INTO HAWKINS STREET LEADING TO N2. PROCEED D TO APPROVED TAXI RANK IN PORT SHEPSTONE. OFFLOAD, LOAD AND RETURN ALONG THE	

		<b>transport</b> Department: Transport Province of KwaZulu-Natal	<b>GAZETTE</b> LGKZNG49-2023-MAR REGION: ALL
12.26	26 22026022068T10052008 - HARDING TAXI RANK TO PIETERMARITZBURG. FROM HARDING TAXI RANK, TURN LEFT TO FIELD STREET, UPON REACHING THE INTERSECTION, TURN LEFT INTO LIVINGSTONE STREET UNTIL APPROACHING THE LIVINGSTONE / HAWKINS STREET INTERSECTION AND TURN RIGHT INTO HAWKINS STREET LEADING TO N2. AT N2, TURN TO THE LEFT (WEST) PROCEED UNTIL TURNING RIGHT TO R56. PROCEED ALONG R56 AND PASS UMZIMKULU, IXOPO, RICHMOND, AND AT PIETERMARITZBURG EITHER TURN LEFT INTO COLLEGE ROAD OR TURN LEFT INTO COMMERCIAL ROAD UNTIL JOINING LONGMARKET STREET INTO APPROVED TAXI RANK IN PIETERMARITZBURG. OFFLOAD, LOAD AND RETURN ALONG THE FORWARD ROUTE IN REVERSE. ONLY DROP OFF AT MZIMKHULU, IXOPO AND RICHMOND.		
12.27	FROM APPROVE	ANDRA ROAD INTO COMMERCIAL STREET IN PIETER HLEHEM, SENEKAL, WINBURG, JOIN R73 TO VIRGINIA	IS STREET INTO N2, JOIN R56, PASS UMZIMKHULU, RICHMOND, THORNVILLE, WARITZBURG, JOIN N3 AND PASS HOWICK, MOOI RIVER, HARRISMITH, JOIN N5 INTO WELKOM TAXI RANK. OFFLOAD, LOAD AND RETURN ALONG THE FORWARD

	transport		GAZETTE		
	Department:		LGKZNG49-2023-MAR		
	Transport				
	Province of KwaZulu-Natal		REGION: ALL		
1)	Application Number: APP0151632	2)	Gazette Number: LGKZNG49-2023-MAR		
3)	Applicant: PN SHAZI	4)	Applicant Address:		
	ID NO. 8002075575082 Association: IZINGOLWENI TAXI OWNERS ASSOCIATION		PO BOX 1870 PORT SHEPSTONE		
	Fristian Lissner Halden NOT ADDI IOADI F				
5)	Existing Licence Holder: NOT APPLICABLE ID NO. NOT APPLICABLE	6)	Existing Licence Holder Address: NOT APPLICABLE		
7)	Type of application: NEW OPERATING LICENCE	8)	Operating Licence Number: NOTAVAILABLE		
9)	Vehicle Type: MINIBUS	10)	1 X 15 (SEATED) + 0 (STANDING)		
11)	Region: UGU-OGWINI				
12.1	21008S21004R10050684 - IZINGOLWENI TO DURBAN				
	FROM APPROVED TAXI RANK IN IZINGOLWENI, TURN LEFT INTO N2 RANK. OFFLOAD, LOAD AND RETURN ALONG THE FORWARD ROUT		LEFT INTO M4. PROCEED ALONG M4 TO DURBAN APPROVED TAXI		
12.2	21008S21008S0050687 - IZINGOLWENI TO EDEN STORE				
	FROM IZINGOLWENI TAXI RANK TAKE P284 TO EDEN STORE APPROVED TAXI RANK. OFFLOAD, LOAD AND RETURN ALONG THE FORWARD ROUTE IN REVERSE.				
12.3	21008S21008S00050709 - IZINGOLWENI RURAL TO HARDING				
	FROM IZINGOLWENI TAXI RANK TURN LEFT TO N2-22.PROCEED ALONG N2-22 INTO HARDING TAXI RANK.OFFLOAD, LOAD AND RETURN ALONG THE FORWARD ROUTE IN REVERSE.				
12.4	21008S21008S00050719 - IZINGOLWENI TO MARGATE				
	FROM IZINGOLWENI TAXI RANK TAKE P284 AND TURN LEFT TO P732 AND STRAIGHT TO MARGATE TAXI RANK AND RETURN ALONG THE SAME ROUTE.				
12.5	21008S21008S00050732 - FROM IZINGOLWENI TAXI RANK TAKE P284, TURN LEFT TO P57 ROAD AND INTO BIZANA TAXI RANK. OFFLOAD, LOAD AND RETURN ALONG THE FORWARD ROUTE IN REVERSE.				
12.6	21008S21008S00050736 - IZINGOLWENI TO ORIBI FLATS				
	FROM IZINGOLWENI TAXI RANK TURN TO N2-22 ORIBI FLATS AND F	RETURN ALONG	THE SAME ROUTE.		
12.7	21008S21008S00050769 - IZINGOLWENI TO THONJENI / MAHLABATHINI.				
	FROM IZINGOLWENI TAXI RANK, TURN LEFT TO N2-22, TURN RIGHT	TO D860 TO TH	ONJENI / MAHLABATHINI AND RETURN ALONG THE SAME ROUTE.		
12.8	21008S21008S00050773 - IZINGOLWENI TO THUNGWA TAXI RANK.				
	FROM IZINGOLWENI TAXI RANK TURN LEFT TO N2-22, TURN RIGHT TO D1084 TO THUNGWA TAXI RANK. OFFLOAD, LOAD AND RETURN ALONG THE FORWARD ROUTE IN REVERSE.				
12.9	21008S2100HE10050765 - IZINGOLWENI TO PORT SHEPSTONE TAXI RANK.				
	FROM IZINGOLWENI TAXI RANK TAKE P284, THEN TURN LEFT TO N THE SAME ROUTE.	2-22 STRAIGHT	THROUGH TO PORT SHEPSTONE TAXI RANK AND RETURN ALONG		
12.10	22064C2206LS10050681 - IZINGOLWENI TO CHIBINI				
	FROM APPROVED TAXI RANK IN IZINGOLWENI TURN RIGHT INTO P RETURN ALONG THE FORWARD ROUTE IN REVERSE.	284,INTO N2,TUF	RN LEFT INTO P58, TO CHIBINI TAXI RANK. OFF LOAD, LOAD AND		
12.11	2209WC2209WC00050609 - IZINGOLWENI TO GCILIMA BAMBULA				
	FROM APPROVED TAXI RANK IN IZINGOLWENI, INTO P284. PROCEE P732 ROAD TO GCILIMA TAXI RANK, OFFLOAD, LOAD AND RETURN				

Z	<b>transport</b> Department:         Transport         Province of KwaZulu-Natal		GAZETTE LGKZNG49-2023-MAR REGION: ALL		
1)	Application Number: APP0151634	2)	Gazette Number: LGKZNG49-2023-MAR		
3)	Applicant: NM SHABANE ID NO. 8407055321086 Association: QOLOQOLO TAXI ASSOCIATION	4)	Applicant Address: P.O BOX 10719 UMZINTO 4200		
5)	Existing Licence Holder: NOT APPLICABLE ID NO. NOT APPLICABLE	6)	Existing Licence Holder Address: NOT APPLICABLE		
7)	Type of application: NEW OPERATING LICENCE	8)	Operating Licence Number: NOTAVAILABLE		
9)	Vehicle Type: MINIBUS	10)	1 X 15 (SEATED) + 0 (STANDING)		
11)					
12.1	22066V2206LS10056319 - UMZINTO TO QOLOQOLO				
12.2	FROM APPROVED TAXI RANK LOAD AND PROCEED WITH P197 AND 22067A2206LS10056323 - PORT SHEPSTONE TO QOLOQOLO	PROCEED WITH	1 P75 TO QUEUQUEU EUCATION.		
12.2					
12.3	FROM APPROVED TAXI RANK LOAD AND PROCEED WITH R102 PRO 2206LS22066V10056333 - NOMOYI TO UMZINTO	ULED SPOFU R	UAD TO LELLAS DRIFT S TO QUEUQUEU LOCATION.		
	FROM APPROVED TAXI RANK LOAD AND PROCEED WITH D955 TO L				
12.4	2206LS2206LS00056318 - EMADUNGENI TO DURBAN.		PROCEED WITTED 355 TO TIELEOS TO OMZINTO TAXI HAIK.		
	FROM EMADUNGENI PICK UP PROCEED WITHI UMGAI ROAD PICK UP PROCEED WITH ROAD P75 PICK UP PROCEED WITH ROAD P197 VIA UMZINTO TAXI RANK DROP OFF ONLY PROCEED WITH P22 PROCEED WITH P23 ROAD VIA SCOTBURGH DROP OFF ONLY PROCEED WITH N2 FREEWAY VIA ISIPINGO THROUGH JOYNER ROAD PROCEED WITH M35 DROP OFF ONLY PROCEED WITH M35 DROP OFF ONLY PROCEED WITH PROSPECTON ROAD BACK TO N2 FREEWAY PROCEED WITH M4 FREEWAY TO WARWICK AVENUE IN DURBAN RANK DROP OFF AND LOAD BACK TO EMADUNGENI.				
12.5	2206LS2206LS00056320 - DURBAN TO QOLOQOLO.				
	FROM APPROVE TAXI RANK LOAD AND PROCEED WITH M4 PROCE LOCATION.	ED WITH N2 SOU	JTH AND PROCEED WITH P197 TO P75 AND QOLOQOLO GET TO		
12.6	2206LS2206LS00056322 - TURTON TO QOLOQOLO.				
	FROM APPROVED TAXI RANK LOAD AND PROCEED TO SPOFU ROAD PROCEED WITH LELLOS DRIFT 5 TO QOLOQOLO LOCATION.				
12.7	2206LS2206LS00056324 - DURBAN TO NOMOYI FROM APPROVED TAXI RANK LOAD AN PROCEED N2 SOUTH AND PROCEED WITH M4 PROCEED N2 SOUTH AND PROCEED WITH P197 TO P75 AND				
12.8	PROCEED WITH LELLOS DRIFT 5 TO D955 TO NOMOYI LOCATION. 2206LS2206LS00056325 - DURBAN TO EMADUNGENI				
	FROM APPROVED TAXI RANK LOAD AND PROCEED WITH M4 PROCEED WITH N2 SOUTH PROCEED WITH P197 TO P75 PROCEED WITH UMGAI ROAD TO MADUNGENI AREA.				
12.9	2206LS2206LS00056328 - DADENI TO DURBAN				
	FROM APPROVED TAXI RANK LOAD AND PROCEED WITH D955 PRO DURBAN TO WARWICK AVENUE.	CEED LELLOS D	RIFT TO P75 PROCEED WITH N2 NORTH PROCEED WITH M4		
12.10	2206LS2206LS00056329 - HYMAN TO TURTON				
	FROM APPROVED TAXI LOAD PROCEED WITH LELLOS DRIFT 5 PRO	CEEWD WITH S	POFU ROAD TO TURTON LOCATION.		
12.11	2206LS2206LS00056330 - LELLOS DRIFT TO TURTON				
	FROM APPROVED TAXI RANK LOAD PROCEED WITH LELLOS DRIFT	5 TO SPOFU RC	AD PROCEED TO TURTON LOCATION.		
	2206LS2206LS00056331 - LELLOS DRIFT TO DURBAN FROM APPROVED TAXI RANK AND PROCEED EITH LELLOS DRIFT 5	PROCEED WITH			
12.12	NO EDEEMAY DOOCEED WITH MA TO MADWICK TAYL DANK		I D955 BHOBHWENI LOATION PROCEED TO R102 PROCEED WITH		
	N2 FREEWAY PROCEED WITH M4 TO WARWICK TAXI RANK. 2206LS2206LS00056332 - EMADUNGENI TO UMGOHA		I D955 BHOBHWENI LOATION PROCEED TO R102 PROCEED WITH		
	2206LS2206LS00056332 - EMADUNGENI TO UMGOHA				
12.13		ENI ROAD PROC			
12.13	2206LS2206LS00056332 - EMADUNGENI TO UMGOHA FROM APPROVED TAXI RANK LOAD AND PROCEED WITH MADUNG		EED WITH P75 TO P197 PROCEED TO UMHOHA TAXI RANK.		
12.13 12.14	2206LS2206LS00056332 - EMADUNGENI TO UMGOHA FROM APPROVED TAXI RANK LOAD AND PROCEED WITH MADUNG 2206LS2206SH10056326 - QOLOQOLO TO SCOTTBURGH FROM APPROVED TAXI RANK LOAD PROCEED WITH P75 PICK UP P		EED WITH P75 TO P197 PROCEED TO UMHOHA TAXI RANK.		
12.13 12.14	2206LS2206LS00056332 - EMADUNGENI TO UMGOHA FROM APPROVED TAXI RANK LOAD AND PROCEED WITH MADUNG 2206LS2206SH10056326 - QOLOQOLO TO SCOTTBURGH FROM APPROVED TAXI RANK LOAD PROCEED WITH P75 PICK UP P TAXI RANK.	ROCEED WITH F	EED WITH P75 TO P197 PROCEED TO UMHOHA TAXI RANK. P197VIA UMZINTO PROCEED WITH P22 TO P23 TO SCOTTBURGH		
12.13 12.14 12.15	2206LS2206LS00056332 - EMADUNGENI TO UMGOHA FROM APPROVED TAXI RANK LOAD AND PROCEED WITH MADUNG 2206LS2206SH10056326 - QOLOQOLO TO SCOTTBURGH FROM APPROVED TAXI RANK LOAD PROCEED WITH P75 PICK UP P TAXI RANK. 2206SH2206LS10056327 - SCOTTBURGH TO QOLOQOLO	ROCEED WITH F	EED WITH P75 TO P197 PROCEED TO UMHOHA TAXI RANK. P197VIA UMZINTO PROCEED WITH P22 TO P23 TO SCOTTBURGH		
12.12 12.13 12.14 12.15 12.16 12.17	2206LS2206LS00056332 - EMADUNGENI TO UMGOHA FROM APPROVED TAXI RANK LOAD AND PROCEED WITH MADUNG 2206LS2206SH10056326 - QOLOQOLO TO SCOTTBURGH FROM APPROVED TAXI RANK LOAD PROCEED WITH P75 PICK UP P TAXI RANK. 2206SH2206LS10056327 - SCOTTBURGH TO QOLOQOLO FROM APPROVED TAXI TRANK LOAD PROCEED WITH P23 TO P22 P	ROCEED WITH F	EED WITH P75 TO P197 PROCEED TO UMHOHA TAXI RANK. 2197VIA UMZINTO PROCEED WITH P22 TO P23 TO SCOTTBURGH 2197 TO P75 TO QOLOQOLO LOACTION.		



## transport

Department: Transport **Province of KwaZulu-Natal** 

# GAZETTE

LGKZNG49-2023-MAR REGION: ALL

12.18 2209WC2206LS00055991 - QOLOQOLO TO DURBAN.

	FROM QOLOQOLO TAXI RANK PICK UP AND PROCEED WITH P197 ROAD, FROM P19 TO N2 FREEWAY PROCEEDING TO DURBAN JOYNER ROAD DROP OFF ONLY PROCEED TO M35 ROAD DROP OFF ONLY PROCEED WITH PROSPECTON ROAD JOINING OLD MAIN ROAD ISIPINGO JOINING M35 DROP OFF ONLY PROCEED TO R102 DROP OFF ONLY PROCEED WITH HIMALAYA ROAD DROP OFF ONLY PROCEED TO M4 FREEWAY TO DURBAN RANK IN WARWICK AVENUE AND RETURN USING M4 FREEWAY BACK TO N2 DIRECT AND RETURN TO KWA QOLOQOLO.
12.19	2209WC2206LS00055995 - NOMOYI TO DURBAN
	FROM NOMOYI /SNAGQU PICK UP AND PROCEED WITH D955 ROAD PICK UP PROCEED WITH LELLOS DRIFT 5 PICK UP A PROCEED WITH ROAD P75 PICK UP AND PROCEED WITH ROAD P197 INTO UMZINTO TAXI RANK, DROP OFF ONLY WITH ROAD P22 JOIN P23 ROAD INTO SCOTTBURGH TAXI RANK DROP OFF ONLY PROCEED WITH N2 FREEWAY INTO ISIPINGO DROP OFF ONLY, PROCEED WITH JOYNER ROADE DROP OFF ONLY PROCEED WITH M35 DROP OFF ONLY, CROSS PROSPECTON ROAD WITH RANA ROAD DROP OFF ONLY PROCEED WITH M35 DROP OFF ONLY CROSS PROSPECTON ROAD WITH RANA ROAD DROP OFF ONLY PROCEED.
12.20	2209WC2209WC00055992 - QOLOQOLO TO TURTON
	FROM QOLOQOLO PROCEED WITH P75 PICK UP AND PROCEED WITH LELLOS DRIFT 5 PICK UP PROCEED WITH SPOFU ROAD PICK UP AND PROCEED TO TURTON RANK AND LOAD BACK TO QOLOQOLO.

	De Tra	ransport epartment: ansport ovince of KwaZulu-f	Natal		LGH	AZETTE (ZNG49-2023-MAR GION: ALL
1)	Application Number	: APP0151637		2)	Gazette Number: LGK	ZNG49-2023-MAR
3)	Applicant: BB CELE ID NO. 65112652560 Association: QOLOO		N	4)	Applicant Address: P.O BOX 30451 HIBBERDENE 4220	
5)	Existing Licence Ho ID NO. NOT APPLIC/	Ider: NOT APPLICABLE ABLE		6)	Existing Licence Hold	er Address:
7)	•• ••	NEW OPERATING LICEN	ICE	8)		mber: NOTAVAILABLE
9)	Vehicle Type: MINIB			10)	1 X 15 (SEATED) + 0 (\$	STANDING)
11)	Region: UGU-OGWI					
12.1	22066V2206LS100563	319 - UMZINTO TO QOLOQOI	LO			
<u> </u>		AXI RANK LOAD AND PROCE		EED WITH	P75 TO QOLOQOLO LOCA	TION.
12.2		323 - PORT SHEPSTONE TO				
		AXI RANK LOAD AND PROCE	ED WITH R102 PROCEED	SPOFU R	DAD TO LELLAS DRIFT 5 TO	O QOLOQOLO LOCATION.
12.3		333 - NOMOYI TO UMZINTO				
				S DRIFT 5	PROCEED WITH D955 TO H	ELLOS TO UMZINTO TAXI RANK.
12.4	2206LS2206LS00056318 - EMADUNGENI TO DURBAN. FROM EMADUNGENI PICK UP PROCEED WITHI UMGAI ROAD PICK UP PROCEED WITH ROAD P75 PICK UP PROCEED WITH ROAD P197 VIA UMZINTO TAXI RANK DROP OFF ONLY PROCEED WITH P22 PROCEED WITH P23 ROAD VIA SCOTBURGH DROP OFF ONLY PROCEED WITH N2 FREEWAY VIA ISIPINGO THROUGH JOYNER ROAD PROCEED WITH M35 DROP OFF ONLY PROCEED WITH M35 DROP OFF ONLY PROCEED WITH PROSPECTON ROAD BACK TO N2 FREEWAY PROCEED WITH M4 FREEWAY TO WARWICK AVENUE IN DURBAN RANK DROP OFF AND LOAD BACK TO EMADUNGENI.					
12.5	2206LS2206LS000563	320 - DURBAN TO QOLOQOL	.0.			
	FROM APPROVE TAX LOCATION.	KI RANK LOAD AND PROCEE	ED WITH M4 PROCEED WIT	TH N2 SOU	TH AND PROCEED WITH P	197 TO P75 AND QOLOQOLO GET TO
12.6	2206LS2206LS000563	322 - TURTON TO QOLOQOL	.0.			
	FROM APPROVED TA	AXI RANK LOAD AND PROCE	EED TO SPOFU ROAD PRO	CEED WIT	H LELLOS DRIFT 5 TO QOL	OQOLO LOCATION.
12.7	FROM APPROVED TA	324 - DURBAN TO NOMOYI AXI RANK LOAD AN PROCEE LOS DRIFT 5 TO D955 TO NC		ED WITH N	14 PROCEED N2 SOUTH AN	ND PROCEED WITH P197 TO P75 AND
12.8	2206LS2206LS000563	325 - DURBAN TO EMADUNG	GENI			TO P75 PROCEED WITH UMGAI ROAD
		AD TO MADUNGENI AREA.				
12.9	FROM APPROVED TA		EED WITH D955 PROCEED	LELLOS D	RIFT TO P75 PROCEED WI	TH N2 NORTH PROCEED WITH M4
12.10	DURBAN TO WARWIG	CK AVENUE. 329 - HYMAN TO TURTON				
12.10		AXI LOAD PROCEED WITH LE				
12.11		330 - LELLOS DRIFT TO TUR		D WITH SI	OFU ROAD TO TURION LO	JCATION.
12.12		AXI RANK LOAD PROCEED V 331 - LELLOS DRIFT TO DUR		SPUEU RO	ND PROCEED TO TURION	LOCATION.
	FROM APPROVED TA	2206LS2206LS00056331 - LELLOS DRIFT TO DURBAN FROM APPROVED TAXI RANK AND PROCEED EITH LELLOS DRIFT 5 PROCEED WITH D955 BHOBHWENI LOATION PROCEED TO R102 PROCEED WITH N2 FREEWAY PROCEED WITH M4 TO WARWICK TAXI RANK.				
12.13		332 - EMADUNGENI TO UMG		AD PROC	EED WITH P75 TO P197 PR	OCEED TO UMHOHA TAXI RANK.
12.13	FROM APPROVED TA	332 - EMADUNGENI TO UMG	EED WITH MADUNGENI RO	AD PROC	EED WITH P75 TO P197 PR	OCEED TO UMHOHA TAXI RANK.
	FROM APPROVED TA 2206LS2206SH100563	332 - EMADUNGENI TO UMG AXI RANK LOAD AND PROCE 326 - QOLOQOLO TO SCOTT	EED WITH MADUNGENI RO TBURGH			OCEED TO UMHOHA TAXI RANK. D WITH P22 TO P23 TO SCOTTBURGH
	FROM APPROVED TA 2206LS2206SH100563 FROM APPROVED TA TAXI RANK.	332 - EMADUNGENI TO UMG AXI RANK LOAD AND PROCE 326 - QOLOQOLO TO SCOTT	EED WITH MADUNGENI RO TBURGH VITH P75 PICK UP PROCEE			
12.14	FROM APPROVED TA 2206LS2206SH100563 FROM APPROVED TA TAXI RANK. 2206SH2206LS100563	332 - EMADUNGENI TO UMG AXI RANK LOAD AND PROCE 326 - QOLOQOLO TO SCOTT AXI RANK LOAD PROCEED V	EED WITH MADUNGENI RO TBURGH VITH P75 PICK UP PROCEE LOQOLO	ED WITH P	197VIA UMZINTO PROCEEI	D WITH P22 TO P23 TO SCOTTBURGH
12.14	FROM APPROVED TA 2206LS2206SH100563 FROM APPROVED TA TAXI RANK. 2206SH2206LS100563 FROM APPROVED TA	332 - EMADUNGENI TO UMG AXI RANK LOAD AND PROCE 326 - QOLOQOLO TO SCOTT AXI RANK LOAD PROCEED W 327 - SCOTTBURGH TO QOL	EED WITH MADUNGENI RO TBURGH VITH P75 PICK UP PROCEE LOQOLO WITH P23 TO P22 PROCEE	ED WITH P	197VIA UMZINTO PROCEEI	D WITH P22 TO P23 TO SCOTTBURGH
12.14 12.15	FROM APPROVED TA 2206LS2206SH100563 FROM APPROVED TA TAXI RANK. 2206SH2206LS100563 FROM APPROVED TA 2209WC22066V10055 FROM QOLOQOLO TA	332 - EMADUNGENI TO UMG AXI RANK LOAD AND PROCE 326 - QOLOQOLO TO SCOTT AXI RANK LOAD PROCEED W 327 - SCOTTBURGH TO QOL AXI TRANK LOAD PROCEED	EED WITH MADUNGENI RO TBURGH VITH P75 PICK UP PROCEE .0QQLO WITH P23 TO P22 PROCEE ITO. DCEED WITH ROAD P75 JC	ED WITH P	197VIA UMZINTO PROCEEI 197 TO P75 TO QOLOQOLO	D WITH P22 TO P23 TO SCOTTBURGH



Department: Transport **Province of KwaZulu-Natal** 

# GAZETTE

LGKZNG49-2023-MAR REGION: ALL

	FROM QOLOQOLO TAXI RANK PICK UP AND PROCEED WITH P197 ROAD, FROM P19 TO N2 FREEWAY PROCEEDING TO DURBAN JOYNER ROAD DROP OFF ONLY PROCEED TO M35 ROAD DROP OFF ONLY PROCEED WITH PROSPECTON ROAD JOINING OLD MAIN ROAD ISIPINGO JOINING M35 DROP OFF ONLY PROCEED TO R102 DROP OFF ONLY PROCEED WITH HIMALAYA ROAD DROP OFF ONLY PROCEED TO M4 FREEWAY TO DURBAN RANK IN WARWICK AVENUE AND RETURN USING M4 FREEWAY BACK TO N2 DIRECT AND RETURN TO KWA QOLOQOLO.
12.19	2209WC2206LS00055995 - NOMOYI TO DURBAN
	FROM NOMOYI /SNAGQU PICK UP AND PROCEED WITH D955 ROAD PICK UP PROCEED WITH LELLOS DRIFT 5 PICK UP A PROCEED WITH ROAD P75 PICK UP AND PROCEED WITH ROAD P197 INTO UMZINTO TAXI RANK, DROP OFF ONLY WITH ROAD P22 JOIN P23 ROAD INTO SCOTTBURGH TAXI RANK DROP OFF ONLY PROCEED WITH N2 FREEWAY INTO ISIPINGO DROP OFF ONLY, PROCEED WITH JOYNER ROADE DROP OFF ONLY PROCEED WITH M35 DROP OFF ONLY, CROSS PROSPECTON ROAD WITH RANA ROAD DROP OFF ONLY PROCEED WITH JOYNER ROADE DROP OFF ONLY CROSS PROSPECTON ROAD WITH RANA ROAD DROP OFF ONLY PROCEED.
12.20	2209WC2209WC00055992 - QOLOQOLO TO TURTON
	FROM QOLOQOLO PROCEED WITH P75 PICK UP AND PROCEED WITH LELLOS DRIFT 5 PICK UP PROCEED WITH SPOFU ROAD PICK UP AND PROCEED TO TURTON RANK AND LOAD BACK TO QOLOQOLO.

4	transport         Department:         Transport         Province of KwaZulu-Natal		GAZETTE LGKZNG49-2023-MAR REGION: ALL		
1)	Application Number: APP0151638	2)	Gazette Number: LGKZNG49-2023-MAR		
3)	Applicant: BB CELE ID NO. 6511265256081 Association: QOLOQOLO TAXI ASSOCIATION	4)	Applicant Address: P.O BOX 30451 HIBBERDENE 4220		
5)	Existing Licence Holder: NOT APPLICABLE ID NO. NOT APPLICABLE	6)	Existing Licence Holder Address: NOT APPLICABLE		
7)	Type of application: NEW OPERATING LICENCE	8)	Operating Licence Number: NOTAVAILABLE		
9)	Vehicle Type: MINIBUS	10)	1 X 15 (SEATED) + 0 (STANDING)		
11)	Region: UGU-OGWINI				
12.1	22066V2206LS10056319 - UMZINTO TO QOLOQOLO				
12.2	FROM APPROVED TAXI RANK LOAD AND PROCEED WITH 22067A2206LS10056323 - PORT SHEPSTONE TO QOLOQO		1 P75 TO QULUQULO LOCATION.		
12.2					
12.3	FROM APPROVED TAXI RANK LOAD AND PROCEED WITH 2206LS22066V10056333 - NOMOYI TO UMZINTO	H R102 PROCEED SPOFU R	OAD TO LELLAS DRIFT 5 TO QOLOQOLO LOCATION.		
12.5					
12.4		H D955 TO LELLOS DRIFT 5	PROCEED WITH D955 TO HELLOS TO UMZINTO TAXI RANK.		
12.4	2206LS2206LS00056318 - EMADUNGENI TO DURBAN. FROM EMADUNGENI PICK UP PROCEED WITHI UMGAI ROAD PICK UP PROCEED WITH ROAD P75 PICK UP PROCEED WITH ROAD P197 VIA UMZINTO TAXI RANK DROP OFF ONLY PROCEED WITH P22 PROCEED WITH P23 ROAD VIA SCOTBURGH DROP OFF ONLY PROCEED WITH N2 FREEWAY VIA ISIPINGO THROUGH JOYNER ROAD PROCEED WITH M35 DROP OFF ONLY PROCEED WITH M35 DROP OFF ONLY PROCEED WITH PROSPECTON ROAD BACK TO N2 FREEWAY PROCEED WITH M4 FREEWAY TO WARWICK AVENUE IN DURBAN RANK DROP OFF AND LOAD BACK TO EMADUNGENI.				
12.5	2206LS2206LS00056320 - DURBAN TO QOLOQOLO.				
	LOCATION.	M4 PROCEED WITH N2 SOU	JTH AND PROCEED WITH P197 TO P75 AND QOLOQOLO GET TO		
12.6	2206LS2206LS00056322 - TURTON TO QOLOQOLO.				
	FROM APPROVED TAXI RANK LOAD AND PROCEED TO S	SPOFU ROAD PROCEED WI	TH LELLOS DRIFT 5 TO QOLOQOLO LOCATION.		
12.7	2206LS2206LS00056324 - DURBAN TO NOMOYI FROM APPROVED TAXI RANK LOAD AN PROCEED N2 SC PROCEED WITH LELLOS DRIFT 5 TO D955 TO NOMOYI LO		M4 PROCEED N2 SOUTH AND PROCEED WITH P197 TO P75 AND		
	2206LS2206LS00056325 - DURBAN TO EMADUNGENI	JUATION.			
12.8	2206LS2206LS00056325 - DURBAN TO EMADUNGENI FROM APPROVED TAXI RANK LOAD AND PROCEED WITH M4 PROCEED WITH N2 SOUTH PROCEED WITH P197 TO P75 PROCEED WITH UMGAI ROAD				
12.8	FROM APPROVED TAXI RANK LOAD AND PROCEED WITH TO MADUNGENI ROAD TO MADUNGENI AREA.	H M4 PROCEED WITH N2 SC	OUTH PROCEED WITH P197 TO P75 PROCEED WITH UMGAI ROAD		
12.8		H M4 PROCEED WITH N2 SC	OUTH PROCEED WITH P197 TO P75 PROCEED WITH UMGAI ROAD		
-	TO MADUNGENI ROAD TO MADUNGENI AREA. 2206LS2206LS00056328 - DADENI TO DURBAN		OUTH PROCEED WITH P197 TO P75 PROCEED WITH UMGAI ROAD		
12.9	TO MADUNGENI ROAD TO MADUNGENI AREA. 2206LS2206LS00056328 - DADENI TO DURBAN FROM APPROVED TAXI RANK LOAD AND PROCEED WITH				
12.9 12.10	TO MADUNGENI ROAD TO MADUNGENI AREA. 2206LS2206LS00056328 - DADENI TO DURBAN FROM APPROVED TAXI RANK LOAD AND PROCEED WITH DURBAN TO WARWICK AVENUE. 2206LS2206LS00056329 - HYMAN TO TURTON FROM APPROVED TAXI LOAD PROCEED WITH LELLOS D	H D955 PROCEED LELLOS D	DRIFT TO P75 PROCEED WITH N2 NORTH PROCEED WITH M4		
12.9 12.10	TO MADUNGENI ROAD TO MADUNGENI AREA. 2206LS2206LS00056328 - DADENI TO DURBAN FROM APPROVED TAXI RANK LOAD AND PROCEED WITH DURBAN TO WARWICK AVENUE. 2206LS2206LS00056329 - HYMAN TO TURTON	H D955 PROCEED LELLOS D	DRIFT TO P75 PROCEED WITH N2 NORTH PROCEED WITH M4		
12.9 12.10 12.11	TO MADUNGENI ROAD TO MADUNGENI AREA.         2206LS2206LS00056328 - DADENI TO DURBAN         FROM APPROVED TAXI RANK LOAD AND PROCEED WITH DURBAN TO WARWICK AVENUE.         2206LS2206LS00056329 - HYMAN TO TURTON         FROM APPROVED TAXI LOAD PROCEED WITH LELLOS D         2206LS2206LS00056330 - LELLOS DRIFT TO TURTON         FROM APPROVED TAXI RANK LOAD PROCEED WITH LELLOS D	H D955 PROCEED LELLOS D	PRIFT TO P75 PROCEED WITH N2 NORTH PROCEED WITH M4 POFU ROAD TO TURTON LOCATION.		
12.9	TO MADUNGENI ROAD TO MADUNGENI AREA.         2206LS2206LS00056328 - DADENI TO DURBAN         FROM APPROVED TAXI RANK LOAD AND PROCEED WITH DURBAN TO WARWICK AVENUE.         2206LS2206LS00056329 - HYMAN TO TURTON         FROM APPROVED TAXI LOAD PROCEED WITH LELLOS D         2206LS2206LS00056330 - LELLOS DRIFT TO TURTON         FROM APPROVED TAXI RANK LOAD PROCEED WITH LELLOS D         2206LS2206LS00056331 - LELLOS DRIFT TO DURBAN         FROM APPROVED TAXI RANK LOAD PROCEED WITH LELLOS DRIFT TO DURBAN	H D955 PROCEED LELLOS D RIFT 5 PROCEEWD WITH S LOS DRIFT 5 TO SPOFU RC	PRIFT TO P75 PROCEED WITH N2 NORTH PROCEED WITH M4 POFU ROAD TO TURTON LOCATION.		
12.9 12.10 12.11 12.12	TO MADUNGENI ROAD TO MADUNGENI AREA.         2206LS2206LS00056328 - DADENI TO DURBAN         FROM APPROVED TAXI RANK LOAD AND PROCEED WITH DURBAN TO WARWICK AVENUE.         2206LS2206LS00056329 - HYMAN TO TURTON         FROM APPROVED TAXI LOAD PROCEED WITH LELLOS D         2206LS2206LS00056330 - LELLOS DRIFT TO TURTON         FROM APPROVED TAXI RANK LOAD PROCEED WITH LELL         2206LS2206LS00056331 - LELLOS DRIFT TO DURBAN	H D955 PROCEED LELLOS D RIFT 5 PROCEEWD WITH S LOS DRIFT 5 TO SPOFU RC	PRIFT TO P75 PROCEED WITH N2 NORTH PROCEED WITH M4 POFU ROAD TO TURTON LOCATION.		
12.9 12.10 12.11 12.12	TO MADUNGENI ROAD TO MADUNGENI AREA.         2206LS2206LS00056328 - DADENI TO DURBAN         FROM APPROVED TAXI RANK LOAD AND PROCEED WITH DURBAN TO WARWICK AVENUE.         2206LS2206LS00056329 - HYMAN TO TURTON         FROM APPROVED TAXI LOAD PROCEED WITH LELLOS D         2206LS2206LS00056330 - LELLOS DRIFT TO TURTON         FROM APPROVED TAXI RANK LOAD PROCEED WITH LELL         2206LS2206LS00056330 - LELLOS DRIFT TO TURTON         FROM APPROVED TAXI RANK LOAD PROCEED WITH LELL         2206LS2206LS00056331 - LELLOS DRIFT TO DURBAN         FROM APPROVED TAXI RANK AND PROCEED EITH LELL         N2 FREEWAY PROCEED WITH M4 TO WARWICK TAXI RA         2206LS2206LS00056332 - EMADUNGENI TO UMGOHA         FROM APPROVED TAXI RANK LOAD AND PROCEED WITH	H D955 PROCEED LELLOS D RIFT 5 PROCEEWD WITH S LOS DRIFT 5 TO SPOFU RC OS DRIFT 5 PROCEED WITH NK.	PRIFT TO P75 PROCEED WITH N2 NORTH PROCEED WITH M4 POFU ROAD TO TURTON LOCATION.		
12.9 12.10 12.11 12.12	TO MADUNGENI ROAD TO MADUNGENI AREA.         2206LS2206LS00056328 - DADENI TO DURBAN         FROM APPROVED TAXI RANK LOAD AND PROCEED WITH DURBAN TO WARWICK AVENUE.         2206LS2206LS00056329 - HYMAN TO TURTON         FROM APPROVED TAXI LOAD PROCEED WITH LELLOS D         2206LS2206LS00056330 - LELLOS DRIFT TO TURTON         FROM APPROVED TAXI RANK LOAD PROCEED WITH LELLOS D         2206LS2206LS00056330 - LELLOS DRIFT TO TURTON         FROM APPROVED TAXI RANK LOAD PROCEED WITH LELL         2206LS2206LS00056331 - LELLOS DRIFT TO DURBAN         FROM APPROVED TAXI RANK AND PROCEED EITH LELLON         PROVED TAXI RANK AND PROCEED EITH LELLON         PROVED TAXI RANK AND PROCEED WITH M4 TO WARWICK TAXI RAN         2206LS2206LS00056332 - EMADUNGENI TO UMGOHA         FROM APPROVED TAXI RANK LOAD AND PROCEED WITH         2206LS2206LS00056332 - OLOQOLO TO SCOTTBURGH	H D955 PROCEED LELLOS D RIFT 5 PROCEEWD WITH S LOS DRIFT 5 TO SPOFU RC OS DRIFT 5 PROCEED WITH NK. H MADUNGENI ROAD PROC	PRIFT TO P75 PROCEED WITH N2 NORTH PROCEED WITH M4 POFU ROAD TO TURTON LOCATION. NAD PROCEED TO TURTON LOCATION. I D955 BHOBHWENI LOATION PROCEED TO R102 PROCEED WITH EED WITH P75 TO P197 PROCEED TO UMHOHA TAXI RANK.		
12.9 12.10 12.11 12.12 12.13 12.14	TO MADUNGENI ROAD TO MADUNGENI AREA.         2206LS2206LS00056328 - DADENI TO DURBAN         FROM APPROVED TAXI RANK LOAD AND PROCEED WITH DURBAN TO WARWICK AVENUE.         2206LS2206LS00056329 - HYMAN TO TURTON         FROM APPROVED TAXI LOAD PROCEED WITH LELLOS D         2206LS2206LS00056330 - LELLOS DRIFT TO TURTON         FROM APPROVED TAXI RANK LOAD PROCEED WITH LELLOS D         2206LS2206LS00056330 - LELLOS DRIFT TO TURTON         FROM APPROVED TAXI RANK LOAD PROCEED WITH LELL         2206LS2206LS00056331 - LELLOS DRIFT TO DURBAN         FROM APPROVED TAXI RANK AND PROCEED EITH LELL         N2 FREEWAY PROCEED WITH M4 TO WARWICK TAXI RA         2206LS2206LS00056332 - EMADUNGENI TO UMGOHA         FROM APPROVED TAXI RANK LOAD AND PROCEED WITH         2206LS2206LS00056332 - EMADUNGENI TO UMGOHA         FROM APPROVED TAXI RANK LOAD AND PROCEED WITH         2206LS2206SH10056326 - QOLOQOLO TO SCOTTBURGH         FROM APPROVED TAXI RANK LOAD PROCEED WITH P75         TAXI RANK.	H D955 PROCEED LELLOS D RIFT 5 PROCEEWD WITH S LOS DRIFT 5 TO SPOFU RC OS DRIFT 5 PROCEED WITH NK. H MADUNGENI ROAD PROC	PRIFT TO P75 PROCEED WITH N2 NORTH PROCEED WITH M4 POFU ROAD TO TURTON LOCATION. NAD PROCEED TO TURTON LOCATION.		
12.9 12.10 12.11	TO MADUNGENI ROAD TO MADUNGENI AREA.         2206LS2206LS00056328 - DADENI TO DURBAN         FROM APPROVED TAXI RANK LOAD AND PROCEED WITH DURBAN TO WARWICK AVENUE.         2206LS2206LS00056329 - HYMAN TO TURTON         FROM APPROVED TAXI LOAD PROCEED WITH LELLOS D         2206LS2206LS00056330 - LELLOS DRIFT TO TURTON         FROM APPROVED TAXI RANK LOAD PROCEED WITH LELLOS D         2206LS2206LS00056331 - LELLOS DRIFT TO TURTON         FROM APPROVED TAXI RANK AND PROCEED WITH LELL N2 FREEWAY PROCEED WITH M4 TO WARWICK TAXI RA         2206LS2206LS00056332 - EMADUNGENI TO UMGOHA         FROM APPROVED TAXI RANK LOAD AND PROCEED WITH 2206LS2206LS00056332 - EMADUNGENI TO UMGOHA         FROM APPROVED TAXI RANK LOAD AND PROCEED WITH 2206LS2206LS00056332 - EMADUNGENI TO UMGOHA         FROM APPROVED TAXI RANK LOAD AND PROCEED WITH 2206LS2206SH10056326 - QOLOQOLO TO SCOTTBURGH         FROM APPROVED TAXI RANK LOAD PROCEED WITH P75 TAXI RANK.         2206LS206LS10056327 - SCOTTBURGH TO QOLOQOLO	H D955 PROCEED LELLOS D RIFT 5 PROCEEWD WITH S LOS DRIFT 5 TO SPOFU RC OS DRIFT 5 PROCEED WITH NK. H MADUNGENI ROAD PROC 5 PICK UP PROCEED WITH F	PRIFT TO P75 PROCEED WITH N2 NORTH PROCEED WITH M4 POFU ROAD TO TURTON LOCATION. AD PROCEED TO TURTON LOCATION. I D955 BHOBHWENI LOATION PROCEED TO R102 PROCEED WITH EED WITH P75 TO P197 PROCEED TO UMHOHA TAXI RANK. P197VIA UMZINTO PROCEED WITH P22 TO P23 TO SCOTTBURGH		
12.9 12.10 12.11 12.12 12.13 12.14 12.15	TO MADUNGENI ROAD TO MADUNGENI AREA.         2206LS2206LS00056328 - DADENI TO DURBAN         FROM APPROVED TAXI RANK LOAD AND PROCEED WITH DURBAN TO WARWICK AVENUE.         2206LS2206LS00056329 - HYMAN TO TURTON         FROM APPROVED TAXI LOAD PROCEED WITH LELLOS D         2206LS2206LS00056330 - LELLOS DRIFT TO TURTON         FROM APPROVED TAXI RANK LOAD PROCEED WITH LELLOS D         2206LS2206LS00056330 - LELLOS DRIFT TO TURTON         FROM APPROVED TAXI RANK LOAD PROCEED WITH LELL         2206LS2206LS00056331 - LELLOS DRIFT TO DURBAN         FROM APPROVED TAXI RANK AND PROCEED EITH LELLO         N2 FREEWAY PROCEED WITH M4 TO WARWICK TAXI RA         2206LS2206LS00056332 - EMADUNGENI TO UMGOHA         FROM APPROVED TAXI RANK LOAD AND PROCEED WITH         2206LS2206LS10056326 - QOLOQOLO TO SCOTTBURGH         FROM APPROVED TAXI RANK LOAD PROCEED WITH P25         TAXI RANK.         2206LS2206LS10056327 - SCOTTBURGH TO QOLOQOLO         FROM APPROVED TAXI TRANK LOAD PROCEED WITH P25	H D955 PROCEED LELLOS D RIFT 5 PROCEEWD WITH S LOS DRIFT 5 TO SPOFU RC OS DRIFT 5 PROCEED WITH NK. H MADUNGENI ROAD PROC 5 PICK UP PROCEED WITH F	PRIFT TO P75 PROCEED WITH N2 NORTH PROCEED WITH M4 POFU ROAD TO TURTON LOCATION. AD PROCEED TO TURTON LOCATION. I D955 BHOBHWENI LOATION PROCEED TO R102 PROCEED WITH EED WITH P75 TO P197 PROCEED TO UMHOHA TAXI RANK. P197VIA UMZINTO PROCEED WITH P22 TO P23 TO SCOTTBURGH		
12.9 12.10 12.11 12.12 12.13 12.14 12.15	TO MADUNGENI ROAD TO MADUNGENI AREA.         2206LS2206LS00056328 - DADENI TO DURBAN         FROM APPROVED TAXI RANK LOAD AND PROCEED WITH DURBAN TO WARWICK AVENUE.         2206LS2206LS00056329 - HYMAN TO TURTON         FROM APPROVED TAXI LOAD PROCEED WITH LELLOS D         2206LS2206LS00056330 - LELLOS DRIFT TO TURTON         FROM APPROVED TAXI RANK LOAD PROCEED WITH LELLOS D         2206LS2206LS00056330 - LELLOS DRIFT TO TURTON         FROM APPROVED TAXI RANK LOAD PROCEED WITH LELL         2206LS2206LS00056331 - LELLOS DRIFT TO DURBAN         FROM APPROVED TAXI RANK AND PROCEED WITH LELL         N2 FREEWAY PROCEED WITH M4 TO WARWICK TAXI RA         2206LS2206LS00056332 - EMADUNGENI TO UMGOHA         FROM APPROVED TAXI RANK LOAD AND PROCEED WITH         2206LS2206SH10056326 - QOLOQOLO TO SCOTTBURGH         FROM APPROVED TAXI RANK LOAD PROCEED WITH P75         TAXI RANK.         2206LS2206LS10056327 - SCOTTBURGH TO QOLOQOLO         FROM APPROVED TAXI TRANK LOAD PROCEED WITH P2         2206LS2206LS100555990 - QOLOQOLO TO UMZINTO.	H D955 PROCEED LELLOS D RIFT 5 PROCEEWD WITH S LOS DRIFT 5 TO SPOFU RC OS DRIFT 5 PROCEED WITH NK. H MADUNGENI ROAD PROC 5 PICK UP PROCEED WITH F	PRIFT TO P75 PROCEED WITH N2 NORTH PROCEED WITH M4 POFU ROAD TO TURTON LOCATION. AD PROCEED TO TURTON LOCATION. I D955 BHOBHWENI LOATION PROCEED TO R102 PROCEED WITH EED WITH P75 TO P197 PROCEED TO UMHOHA TAXI RANK. P197VIA UMZINTO PROCEED WITH P22 TO P23 TO SCOTTBURGH		
12.9 12.10 12.11 12.12 12.13 12.14	TO MADUNGENI ROAD TO MADUNGENI AREA.         2206LS2206LS00056328 - DADENI TO DURBAN         FROM APPROVED TAXI RANK LOAD AND PROCEED WITH DURBAN TO WARWICK AVENUE.         2206LS2206LS00056329 - HYMAN TO TURTON         FROM APPROVED TAXI LOAD PROCEED WITH LELLOS D         2206LS2206LS00056330 - LELLOS DRIFT TO TURTON         FROM APPROVED TAXI RANK LOAD PROCEED WITH LELLOS D         2206LS2206LS00056330 - LELLOS DRIFT TO TURTON         FROM APPROVED TAXI RANK LOAD PROCEED WITH LELL         2206LS2206LS00056331 - LELLOS DRIFT TO DURBAN         FROM APPROVED TAXI RANK AND PROCEED EITH LELLO         N2 FREEWAY PROCEED WITH M4 TO WARWICK TAXI RA         2206LS2206LS00056332 - EMADUNGENI TO UMGOHA         FROM APPROVED TAXI RANK LOAD AND PROCEED WITH         2206LS2206LS10056326 - QOLOQOLO TO SCOTTBURGH         FROM APPROVED TAXI RANK LOAD PROCEED WITH P25         TAXI RANK.         2206LS2206LS10056327 - SCOTTBURGH TO QOLOQOLO         FROM APPROVED TAXI TRANK LOAD PROCEED WITH P25	H D955 PROCEED LELLOS D RIFT 5 PROCEEWD WITH S LOS DRIFT 5 TO SPOFU RC OS DRIFT 5 PROCEED WITH NK. H MADUNGENI ROAD PROC 5 PICK UP PROCEED WITH F 23 TO P22 PROCEED WITH F	PRIFT TO P75 PROCEED WITH N2 NORTH PROCEED WITH M4 POFU ROAD TO TURTON LOCATION. AD PROCEED TO TURTON LOCATION. I D955 BHOBHWENI LOATION PROCEED TO R102 PROCEED WITH EED WITH P75 TO P197 PROCEED TO UMHOHA TAXI RANK. P197VIA UMZINTO PROCEED WITH P22 TO P23 TO SCOTTBURGH		



Department: Transport **Province of KwaZulu-Natal** 

# GAZETTE

LGKZNG49-2023-MAR REGION: ALL

	FROM QOLOQOLO TAXI RANK PICK UP AND PROCEED WITH P197 ROAD, FROM P19 TO N2 FREEWAY PROCEEDING TO DURBAN JOYNER ROAD DROP OFF ONLY PROCEED TO M35 ROAD DROP OFF ONLY PROCEED WITH PROSPECTON ROAD JOINING OLD MAIN ROAD ISIPINGO JOINING M35 DROP OFF ONLY PROCEED TO R102 DROP OFF ONLY PROCEED WITH HIMALAYA ROAD DROP OFF ONLY PROCEED TO M4 FREEWAY TO DURBAN RANK IN WARWICK AVENUE AND RETURN USING M4 FREEWAY BACK TO N2 DIRECT AND RETURN TO KWA QOLOQOLO.
12.19	2209WC2206LS00055995 - NOMOYI TO DURBAN
	FROM NOMOYI /SNAGQU PICK UP AND PROCEED WITH D955 ROAD PICK UP PROCEED WITH LELLOS DRIFT 5 PICK UP A PROCEED WITH ROAD P75 PICK UP AND PROCEED WITH ROAD P197 INTO UMZINTO TAXI RANK, DROP OFF ONLY WITH ROAD P22 JOIN P23 ROAD INTO SCOTTBURGH TAXI RANK DROP OFF ONLY PROCEED WITH N2 FREEWAY INTO ISIPINGO DROP OFF ONLY, PROCEED WITH JOYNER ROADE DROP OFF ONLY PROCEED WITH M35 DROP OFF ONLY, CROSS PROSPECTON ROAD WITH RANA ROAD DROP OFF ONLY PROCEED WITH M35 DROP OFF ONLY CROSS PROSPECTON ROAD WITH RANA ROAD DROP OFF ONLY PROCEED.
12.20	2209WC2209WC00055992 - QOLOQOLO TO TURTON
	FROM QOLOQOLO PROCEED WITH P75 PICK UP AND PROCEED WITH LELLOS DRIFT 5 PICK UP PROCEED WITH SPOFU ROAD PICK UP AND PROCEED TO TURTON RANK AND LOAD BACK TO QOLOQOLO.

		<b>transport</b> Department: Transport Province of KwaZulu-Natal		GAZETTE LGKZNG49-2023-MAR REGION: ALL	
1)	Application Nun	nber: APP0151639	2)	Gazette Number: LGKZNG49-2023-MAR	
3)	Applicant: BB C ID NO. 65112652 Association: QC		4)	Applicant Address: P.O BOX 30451 HIBBERDENE 4220	
5)	Existing Licence ID NO. NOT APP	Holder: NOT APPLICABLE	6)	Existing Licence Holder Address: NOT APPLICABLE	
7)		ion: NEW OPERATING LICENCE	8)	Operating Licence Number: NOTAVAILABLE	
9)	Vehicle Type: M		10)	1 X 15 (SEATED) + 0 (STANDING)	
11)	Region: UGU-O				
12.1	22066V2206LS10	0056319 - UMZINTO TO QOLOQOLO			
10.5		ED TAXI RANK LOAD AND PROCEED WITH P197 A	AND PROCEED WITH	1 P75 TO QOLOQOLO LOCATION.	
12.2		0056323 - PORT SHEPSTONE TO QOLOQOLO			
10.0			PROCEED SPOFU R	OAD TO LELLAS DRIFT 5 TO QOLOQOLO LOCATION.	
12.3		0056333 - NOMOYI TO UMZINTO			
12.4			TO LELLOS DRIFT 5	PROCEED WITH D955 TO HELLOS TO UMZINTO TAXI RANK.	
12.4	2206LS2206LS00056318 - EMADUNGENI TO DURBAN. FROM EMADUNGENI PICK UP PROCEED WITHI UMGAI ROAD PICK UP PROCEED WITH ROAD P75 PICK UP PROCEED WITH ROAD P197 VIA UMZINTO TAXI RANK DROP OFF ONLY PROCEED WITH P22 PROCEED WITH P23 ROAD VIA SCOTBURGH DROP OFF ONLY PROCEED WITH N2 FREEWAY VIA ISIPINGO THROUGH JOYNER ROAD PROCEED WITH M35 DROP OFF ONLY PROCEED WITH PROSPECTON ROAD BACK TO N2 FREEWAY PROCEED WITH M4 FREEWAY TO WARWICK AVENUE IN DURBAN RANK DROP OFF AND LOAD BACK TO EMADUNGEN.				
12.5	2206LS2206LS00	0056320 - DURBAN TO QOLOQOLO.			
	FROM APPROVE TAXI RANK LOAD AND PROCEED WITH M4 PROCEED WITH N2 SOUTH AND PROCEED WITH P197 TO P75 AND QOLOQOLO GET TO LOCATION.				
12.6	2206LS2206LS00	0056322 - TURTON TO QOLOQOLO.			
		ED TAXI RANK LOAD AND PROCEED TO SPOFU F	ROAD PROCEED WIT	TH LELLOS DRIFT 5 TO QOLOQOLO LOCATION.	
12.7	FROM APPROVE	1056324 - DURBAN TO NOMOYI ED TAXI RANK LOAD AN PROCEED N2 SOUTH AN LELLOS DRIFT 5 TO D955 TO NOMOYI LOCATIOI		M4 PROCEED N2 SOUTH AND PROCEED WITH P197 TO P75 AND	
12.8	2206LS2206LS00	0056325 - DURBAN TO EMADUNGENI		OUTH PROCEED WITH P197 TO P75 PROCEED WITH UMGAI ROAD	
		ROAD TO MADUNGENI AREA.			
12.9	2206LS2206LS00	0056328 - DADENI TO DURBAN			
		ED TAXI RANK LOAD AND PROCEED WITH D955 F RWICK AVENUE.	PROCEED LELLOS D	RIFT TO P75 PROCEED WITH N2 NORTH PROCEED WITH M4	
12.10	2206LS2206LS00	0056329 - HYMAN TO TURTON			
	FROM APPROVE	ED TAXI LOAD PROCEED WITH LELLOS DRIFT 5 F	PROCEEWD WITH SI	POFU ROAD TO TURTON LOCATION.	
12.11	2206LS2206LS00	0056330 - LELLOS DRIFT TO TURTON			
	FROM APPROVE	ED TAXI RANK LOAD PROCEED WITH LELLOS DR	RIFT 5 TO SPOFU RO	AD PROCEED TO TURTON LOCATION.	
12.12		0056331 - LELLOS DRIFT TO DURBAN		1 D955 BHOBHWENI LOATION PROCEED TO R102 PROCEED WITH	
12.13	N2 FREEWAY PF	ROCEED WITH M4 TO WARWICK TAXI RANK. 0056332 - EMADUNGENI TO UMGOHA			
	FROM APPROVE	ED TAXI RANK LOAD AND PROCEED WITH MADU	NGENI ROAD PROC	EED WITH P75 TO P197 PROCEED TO UMHOHA TAXI RANK.	
12.14	2206LS2206SH10	0056326 - QOLOQOLO TO SCOTTBURGH			
	FROM APPROVE TAXI RANK.	ED TAXI RANK LOAD PROCEED WITH P75 PICK U	P PROCEED WITH P	P197VIA UMZINTO PROCEED WITH P22 TO P23 TO SCOTTBURGH	
12.15	2206SH2206LS10	0056327 - SCOTTBURGH TO QOLOQOLO			
		ED TAXI TRANK LOAD PROCEED WITH P23 TO P2	22 PROCEED WITH F	P197 TO P75 TO QOLOQOLO LOACTION.	
12.16	2209WC22066V1	0055990 - QOLOQOLO TO UMZINTO.			
12.17		LO TAXI RANK PICK UP AND PROCEED WITH RO 0055993 - QOLOQOLO TO PORT SHEPSTONE	AD P75 JOINING UM	IZINTO TAXI RANK DIRECT AND RETURN.	
12.17					
		LO PROCEED WITH P75 PICK AND PROCEED WI R102 DIRECT TO PORT SHEPSTONE RANK AND		PICK UP AND PROCEED WITH SPOFU ROAD PICK UP AND LOQOLO.	



Department: Transport Province of KwaZulu-Natal

# GAZETTE

LGKZNG49-2023-MAR **REGION: ALL** 

12.18	2209WC2206LS00055991 - QOLOQOLO TO DURBAN.
	FROM QOLOQOLO TAXI RANK PICK UP AND PROCEED WITH P197 ROAD, FROM P19 TO N2 FREEWAY PROCEEDING TO DURBAN JOYNER ROAD DROP OFF ONLY PROCEED TO M35 ROAD DROP OFF ONLY PROCEED WITH PROSPECTON ROAD JOINING OLD MAIN ROAD ISIPINGO JOINING M35 DROP OFF ONLY PROCEED TO R102 DROP OFF ONLY PROCEED WITH HIMALAYA ROAD DROP OFF ONLY PROCEED TO M4 FREEWAY TO DURBAN RANK IN WARWICK AVENUE AND RETURN USING M4 FREEWAY BACK TO N2 DIRECT AND RETURN TO KWA QOLOQOLO.
12.19	2209WC2206LS00055995 - NOMOYI TO DURBAN
	FROM NOMOYI /SNAGQU PICK UP AND PROCEED WITH D955 ROAD PICK UP PROCEED WITH LELLOS DRIFT 5 PICK UP A PROCEED WITH ROAD P75 PICK UP AND PROCEED WITH ROAD P197 INTO UMZINTO TAXI RANK, DROP OFF ONLY WITH ROAD P22 JOIN P23 ROAD INTO SCOTTBURGH TAXI RANK DROP OFF ONLY PROCEED WITH N2 FREEWAY INTO ISIPINGO DROP OFF ONLY, PROCEED WITH JOYNER ROADE DROP OFF ONLY PROCEED WITH M35 DROP OFF ONLY, CROSS PROSPECTON ROAD WITH RANA ROAD DROP OFF ONLY PROCEED WITH M35 DROP OFF ONLY CROSS PROSPECTON ROAD WITH RANA ROAD DROP OFF ONLY PROCEED.
12.20	2209WC2209WC00055992 - QOLOQOLO TO TURTON
	FROM QOLOQOLO PROCEED WITH P75 PICK UP AND PROCEED WITH LELLOS DRIFT 5 PICK UP PROCEED WITH SPOFU ROAD PICK UP AND PROCEED TO TURTON RANK AND LOAD BACK TO QOLOQOLO.

		<b>transport</b> Department: Transport		GAZETTE LGKZNG49-2023-MAR		
~	ALLOS ALLE SAND	Province of KwaZulu-Natal		REGION: ALL		
1)	Application Nun	iber: APP0151641	2)	Gazette Number: LGKZNG49-2023-MAR		
3)	Applicant: KS H ID NO. 58042554 Association: ZA		4)	Applicant Address: PO BOX 344 PAULPIETERSBURG KWAZULU-NATAL 3180		
5)	Existing Licence ID NO. NOT APP	Holder: NOT APPLICABLE LICABLE	6)	Existing Licence Holder Address: NOT APPLICABLE		
7)	Type of applicat	ion: NEW OPERATING LICENCE	8)	Operating Licence Number: LGKZN0303000715		
9)	Vehicle Type: M Region: UTHUK		10)	1 X 15 (SEATED) + 0 (STANDING)		
11) 12.1	2207J82100GN00 FROM APPROVE	052995 - LUNERBURG TO PAULPIETERSBURG D TAXI RANK AT LUNERBURG TO APPROVED TAXI IN P.	AULPIETTER	SBURG FROM LUNERBURG TO JOIN MARK STREET, TURN RIGHT		
12.2	2207J82100GN00	EET, TURN LEFT STRAIGHT TO KRUGER STREET, STRA 1052998 - LUTHILUNYE TO PAULPIETERSBURG				
	RIGHT TO MIDDI	E STREET, TURN LEFT STRAIGHT TO KRUGER STREET		PIETTERSBURG FROM LUTHILUNYE TO JOIN MARK STREET, TURN INTO THE RANK,		
12.3	FROM PAULPIET STREET, JOIN R PASSENGERS, S	33, STRAIGHT ON WITH R33, TURN RIGHT TO R34, PASS	OSIZWENI,	BERT STREET, TURN RIGHT TO KERK STREET, TURN LEFT TO HIGH AND DROP PASSENGERS, PASS MADADENI AND DROP TREET AND TURN RIGHT WITH ALLEN STREET, STRAIGHT TO		
12.4	2207J821004R10	179031 - PAULPIETERSBURG TO DURBAN - ALTERNATIN	/E.			
	JOIN R33, PROC PASS ESHOWE, BALLITO AND TU UMNGENI ROAL	FROM TAXI RANK TURN RIGHT TO KRUGER STREET TURN LEFT TO JOUBERT STREET, TURN LEFT TO MARK STREET, TURN LEFT TO HIGH STREET TO JOIN R33, PROCEED AND PASS VRYHEID TURN LEFT TO R69 AND TURN RIGHT R34 AND PROCEED TO PASS MELMOTH STRAIGHT UNTIL ROAD R66 PASS SHOWE, GINGINDLOVU AND TURN RIGHT TO DOKODWENI TOLL PLAZA TO JOIN N2 STRAIGHT TO MVOTI TOLL PLAZA TULL OFF RAMP TO BALLITO AND TURN LEFT AND TURN RIGHT TO JOIN M4 RUTH FIRST HIGHWAY TO DURBAN THEN TURN RIGHT TO ARGYLE ROAD THEN TURN LEFT UMNGENI ROAD R102 STRAIGHT TO DURBAN STATION TO DROP AND PICK REFURN FROM ASBORNE STREET TURN RIGHT TO FIRST AVENUE TILL STANFORD HULL STREET AND TURN RIGHT TO JOIN ARGYLE ROAD UNTIL PALAPIENT DI DURBAN STATION TO DROP AND PICK REFURN FROM ASBORNE STREET TURN RIGHT TO FIRST AVENUE TILL STANFORD HULL STREET AND TURN RIGHT TO ARGYLE ROAD UNTIL PALAPIENT DI DURBAN STATION TO DROP AND PICK REFURN FROM ASBORNE STREET TURN RIGHT TO FIRST AVENUE TILL STANFORD HULL STREET AND TURN RIGHT TO ARGYLE ROAD UNTIL PALAPIENT PICK.				
12.5	2207J81205GJ10179045 - FROM PAULPIETERSBURG TO JOHANNESBURG – ALTERNATIVE					
	STRAIGHT TO LU STREET STRAIG TO KROGH STRI R23 AND PASS E TURN LEFT TO J STREET, TURN F	JNEBURG ROAD, TURN LEFT TO R543 ROAD STRAIGHT HT AND TURN RIGHT TO R23 ROAD STRAIGHT TO STAN EET R23 ROAD STRAIGHT TO STANDERTON AND PASS, IALFOUR, STRAIGHT PASS HEIDELBERG STRAIGHT TO OE SLOVO DRIVE AND JOIN STEMERT STREET AND TU	TO WAKKEF IDERTON AN STRAIGHT N3 AND PAS RN LEFT TO	TT TO JOURBERT STREET, TURN LEFT TO MARK STREET AND STROOM AND PASS, STRAIGHT AND PASS VOLKSRUST TO DEKOK ID PASS, STRAIGHT TO NELSON MANDELA DRIVE AND TURN LEFT TO NELSON MANDELA DRIVE AND TURN LEFT TO KROGH STREET IS VOOSLORUS STRAIGHT TO M2 STRAIGHT TO JOHANNESBURG MIND STREET, TURN LEFT TO BEIT STREET AND JOIN BOK THEN TURN LEFT TO KUNS MUSEUM STREET, TURN RIGHT		
12.6	FROM PIENSRAI	052972 - BILANYONI TO PAULPIETERSBURG. ND ROAD P271, VIA NGWANYA, TURN LEFT TO JOINR33, TREET RIGHT INTO TAXI RANK, PICK AND DROP PASSE	STRAIGHT NGERS.	INTO MARK STREET, TURN LEFT INTO HIGH STREET, TURN LEFT		
12.7		052976 - APPROVED TAXI RANK AT LUJOJWANA TO APP				
		NA, PIENSRAND ROAD P271, TURN LEFT TO JOIN R33, S TAXI RANK, DROP AND PICK PASSENGERS.	STRAIGHT IN	ITO MARK STREET, TURN LEFT INTO JOUBERT STREET, TURN		
12.8		)52970 - MDWADLAZA TO PAULPIETERSBURG AZA INTO PIENSRAND P271,TURN LEFT TO JOIN R33, ST	RAIGHT INT	O MARK STREET TURN INTO JOUBERT		
12.9	FROM DUMBE L	052973 - DUMBE TO PAULPIETERSBURG DCATION TURN RIGHT TO JOIN R33, STRAIGHT INTO MA INTO THE TAXI RANK, PICK AND DROP PASSENGERS	ARK STREET	, TURN LEFT INTO HIGH STREET, TURN LEFT INTO KRUGER		
12.10	FROM APPROVE		FROM THO	ITERSBURG LAKELE JOIN PIENSRAND ROAD P271, TURN LEFT TO JOIN R33, R STREET, RIGHT INTO THE TAXI RANK, DROP AND PICK		
		ND ROAD P271, TURN LEFT TO JOIN R33, STRAIGHT TO RIGHT INTO THE TAXI RANK, PICK AND DROP PASSENG		ET, TURN INTO JOUBERT STREET, TURN RIGHT INTO KERK		
12.11	FROM APPROVE	052975 - LONGRIDGE TO PAULPIETERSBURG D TAXI RANK AT LONGRIDGE TURN LEFT TO JOIN R33, IGER STREET, STRAIGHT INTO THE RANK, DROP AND F		O PAULPIETTERSBURG, TURN LEFT TO HIGH STREET, TURN NGERS		
12.12	FROM MANGOS	052977 - MANGOSUTHU TO PAULPIETERSBURG JTHU INTO PIENSRANS ROAD P271, TURN LEFT TO R33 , DROP AND PICK PASSENGERS	, STRAIGHT	INTO MARK STREET, TURN INTO JOUBERT STREET, TURN RIGHT		
12.13	FROM OPHUZAN	052978 - OPHUZANE TO PAULPIETERSBURG IE, JOIN PIENSRAND ROAD P271, TURN LEFT TO JOIN R EET, TURN RIGHT INTO THE TAXI RANK, DROP AND PICI		IT INTO MARK STREET, TURN INTO JOUBERT STREET, TURN RIGHT ERS		
12.14	FROM UBIVANY	THE RANK, PICK AND DROP PASSENGERS	ERSBURG,	FURN LEFT TO HIGH STREET, TURN RIGHT INTO KRUGER STREET,		
12.15	FROM APPROVE	)52981 - KLEMPSLUST TO PAULPIETERSBURG D TAXI RANK KLEMPSLUST TURN LEFT TO JOIN R33, S' TREET, STRAIGHT INTO THE RANK, DROP AND PICK PA		PAULPIETTERSBURG, TURN LEFT TO HIGH STREET, TURN RIGHT		



### GAZETTE LGKZNG49-2023-MAR REGION: ALL

12.16 2100GN2207J510055221 - PAULPIETERSBURG TO VRYHEID

FROM TAXI RANK PAULPIETERSBURG TO VRYHEID, STRAIGHT TO NATAL SPAR, TURN RIGHT INTO R33, RIGHT INTO TAXI RANK IN VRYHEID.

	<b>transport</b> Department:         Transport         Province of KwaZulu-Natal		GAZETTE LGKZNG49-2023-MAR REGION: ALL				
1)	Application Number: APP0151647	2)	Gazette Number: LGKZNG49-2023-MAR				
3)	Applicant: PN SHAZI ID NO. 8002075575082 Association: IZINGOLWENI TAXI OWNERS ASSOCIATION	<b>4)</b>	Applicant Address: PO BOX 1870 IZINGOLWENI 4260				
5)	Existing Licence Holder: NOT APPLICABLE ID NO. NOT APPLICABLE	6)	Existing Licence Holder Address: NOT APPLICABLE				
7)	Type of application: NEW OPERATING LICENCE	8)	Operating Licence Number: NOTAVAILABLE				
9)	Vehicle Type: MINIBUS	10)	1 X 15 (SEATED) + 0 (STANDING)				
11)	Region: UGU-OGWINI						
12.1	21008S21004R10050684 - IZINGOLWENI TO DURBAN						
	FROM APPROVED TAXI RANK IN IZINGOLWENI, TURN LEFT IN RANK. OFFLOAD, LOAD AND RETURN ALONG THE FORWARD		LEFT INTO M4. PROCEED ALONG M4 TO DURBAN APPROVED TAXI				
12.2	21008S21008S00050687 - IZINGOLWENI TO EDEN STORE						
	FROM IZINGOLWENI TAXI RANK TAKE P284 TO EDEN STORE APPROVED TAXI RANK. OFFLOAD, LOAD AND RETURN ALONG THE FORWARD ROUTE IN REVERSE.						
12.3	21008S21008S00050709 - IZINGOLWENI RURAL TO HARDING						
	FROM IZINGOLWENI TAXI RANK TURN LEFT TO N2-22.PROCEI FORWARD ROUTE IN REVERSE.	ED ALONG N2-22 INTO	HARDING TAXI RANK.OFFLOAD, LOAD AND RETURN ALONG THE				
12.4	21008S21008S00050719 - IZINGOLWENI TO MARGATE	GOLWENI TO MARGATE					
	FROM IZINGOLWENI TAXI RANK TAKE P284 AND TURN LEFT T ROUTE.	O P732 AND STRAIGH	T TO MARGATE TAXI RANK AND RETURN ALONG THE SAME				
12.5	21008S21008S00050732 - FROM IZINGOLWENI TAXI RANK TAK RETURN ALONG THE FORWARD ROUTE IN REVERSE.	E P284, TURN LEFT TO	) P57 ROAD AND INTO BIZANA TAXI RANK. OFFLOAD, LOAD AND				
12.6	21008S21008S00050736 - IZINGOLWENI TO ORIBI FLATS						
	FROM IZINGOLWENI TAXI RANK TURN TO N2-22 ORIBI FLATS	AND RETURN ALONG	THE SAME ROUTE.				
12.7	21008S21008S00050769 - IZINGOLWENI TO THONJENI / MAHL	ABATHINI.					
	FROM IZINGOLWENI TAXI RANK, TURN LEFT TO N2-22, TURN	RIGHT TO D860 TO TH	ONJENI / MAHLABATHINI AND RETURN ALONG THE SAME ROUTE.				
12.8	21008S21008S00050773 - IZINGOLWENI TO THUNGWA TAXI R	ANK.					
	FROM IZINGOLWENI TAXI RANK TURN LEFT TO N2-22, TURN F FORWARD ROUTE IN REVERSE.	RIGHT TO D1084 TO TH	HUNGWA TAXI RANK. OFFLOAD, LOAD AND RETURN ALONG THE				
12.9	21008S2100HE10050765 - IZINGOLWENI TO PORT SHEPSTONE	E TAXI RANK.					
	FROM IZINGOLWENI TAXI RANK TAKE P284, THEN TURN LEFT THE SAME ROUTE.	TO N2-22 STRAIGHT	THROUGH TO PORT SHEPSTONE TAXI RANK AND RETURN ALONG				
12.10	22064C2206LS10050681 - IZINGOLWENI TO CHIBINI						
	FROM APPROVED TAXI RANK IN IZINGOLWENI TURN RIGHT IN RETURN ALONG THE FORWARD ROUTE IN REVERSE.	NTO P284,INTO N2,TUP	RN LEFT INTO P58, TO CHIBINI TAXI RANK. OFF LOAD, LOAD AND				
12.11	2209WC2209WC00050609 - IZINGOLWENI TO GCILIMA BAMBU	A					
	FROM APPROVED TAXI RANK IN IZINGOLWENI, INTO P284. PF P732 ROAD TO GCILIMA TAXI RANK, OFFLOAD, LOAD AND RE		NTO APPROVED TAXI RANK BAMBULA TAXI RANK, TURN LEFT TO RWARD ROUTE IN REVERSE.				

		<b>transport</b> Department: Transport Province of KwaZulu-Natal		GAZETTE LGKZNG49-2023-MAR REGION: ALL		
1)	Application Nun	nber: APP0151648	2)	Gazette Number: LGKZNG49-2023-MAR		
3)	Applicant: NJ N ID NO. 62101054 Association: INI		4)	Applicant Address: P O BOX 14277 PIETERMARITZBURG 3201		
5)	Existing Licence ID NO. NOT APP	e Holder: NOT APPLICABLE PLICABLE	6)	Existing Licence Holder Address: NOT APPLICABLE		
7)	Type of applicat	ion: NEW OPERATING LICENCE	8)	Operating Licence Number: NOTAVAILABLE		
9)	Vehicle Type: M	INIBUS	10)	1 X 15 (SEATED) + 0 (STANDING)		
11)	Region: UMGUN	IGUNDLOVU				
12.1	22068T22068T00	053223 - INKANYEZI TO PIETERMARITZBURG (VIA DU	URBAN ROAD)			
	SCHOOL, RETU TO : BERG STRE OUTBOUND (RE					

		<b>transport</b> Department: Transport Province of KwaZulu-Natal		GAZETTE LGKZNG49-2023-MAR REGION: ALL		
1)	Application Nun	nber: APP0151654	2)	Gazette Number: LGKZNG49-2023-MAR		
3)	Applicant: GJ M ID NO. 65102103 Association: UN		4)	Applicant Address: PO BOX 531 UMZINTO 4200		
5)	Existing Licence ID NO. 66051554	e Holder: MM MSOMI 149085	6)	Existing Licence Holder Address: PO BOX 10841 UMZINTO 4200		
7)	Type of applicat	ion: DECEASED TRANSFER	8)	Operating Licence Number: LGKZN1003001322		
9)	Vehicle Type: M	INIBUS	10)	1 X 14 (SEATED) + 0 (STANDING)		
11)	Region: UGU-O	GWINI				
12.1	UMGAI TAXI RAN	)053229 - UMGAI TO HIGHFLATS NK INTO D492, JOIN ROAD P245, INTO R612, DROP ) AND RETURN ALONG FORWARD ROUTE IN REVE		949, DROP ONLY AND PROCEED TO HIGHFLATS TAXI RANK.		
12.2	UMGAI TAXI RAN	2206LS22067A10053230 - UMGAI TO PORT SHEPSTONE UMGAI TAXI RANK INTO ROAD D492, JOIN D492, JOIN R102 DROP OFF ONLY, JOIN RYDEA THEN PROCEED TO PORT SHEPSTONE TAXI RANK. OFFLOAD AND RETURN ALONG FORWARD ROUTE IN REVERSE.				
12.3			AD P 197, THEN PF	ROCEED TO UMZINTO TAXI RANK. OFFLOAD AND RETURN ALONG		
12.4	FROM UMGAI TA			ROAD THEN PROCEED TO SCOTTSBURGH TAXI RANK DROP OFF D AND RETURN ALONG FORWARD ROUTE IN REVERSE.		

		<b>transport</b> Department: Transport Province of KwaZulu-Natal		GAZETTE LGKZNG49-2023-MAR REGION: ALL
1)	Application Num	nber: APP0151660	2)	Gazette Number: LGKZNG49-2023-MAR
3)	Applicant: S KH. ID NO. 92041563 Association: KW		4)	Applicant Address: A4711 MZWILILI ROAD KWA-NDENGEZI DURBAN 3607
5)	Existing Licence ID NO. 82111556	Polder: NS KHANYILE 11085	6)	Existing Licence Holder Address: A 4711 MZWILILI ROAD KWA-NDENGEZI DURBAN KWA-ZULU NATAL 3601
7)	Type of applicat	ion: DECEASED TRANSFER	8)	Operating Licence Number: LGKZN1503002753
9)	Vehicle Type: M	INIBUS	10)	1 X 15 (SEATED) + 0 (STANDING)
11)	Region: DURBA	N WEST		
12.1	FROM KWANDER INTO THE M1, PF TURN RIGHT INT KWANDENGEZI ROAD, TURN LEI SHEPSTONE RO	ROCEED INTO AND ALONG RICHMOND ROAD, INTO WE O ANDERSON STREET TAXI RANK IN PINETOWN, AND TO NEW GERMANY AND RETURN: FROM KWANDENGEZ FT INTO THE M1, PROCEED INTO AND ALONG RICHMON	STMEAD ANI RETURN TO ZI TAXI RANK ND ROAD, IN RSON STREE	RICHMOND ROAD (MR518 WHICH BECOMES MR468), TURN LEFT D BACK INTO RICHMOND ROAD, INTO AND ALONG OLD MAIN ROAD, KWANDENGEZI TAXI RANK AND RETURN USING THE SAME ROUTE. IN TOM-TOM ROAD, RIGHT INTO AND ALONG OLD RICHMOND TO AND ALONG OLD MAIN ROAD, INTO CROMPTON STREET, INTO T TAXI RANK ALONG CROMPTON STREET, LAUTH ROAD, INDENGEZI TAXI RANK USING THE SAME ROUTE.
12.2	FROM KWANDEI HIGHWAY IN AN WARWICK AVEN NGEZI TAXI RAN 2.2 FROM KWAN LEFT INTO M1, P WESTERN FREE INTO RUSSEL ST	EASTERLY DIRECTION AND PROCEED INTO GRIMSBY UE, INTO ALICE STREET, LEFT INTO LEOPOLD STREET K GENERALLY ALONG THE SAME ROOUTE IN THE OPP DENGEZI TAXI RANK IN TOM-TOM ROAD, RIGHT INTO A ROCEED INTO AND ALONG RICHMOND ROAD TO THE G WAY (EAST) INTO OLD DUTCH ROAD, INTO ALICE STRE	Road, Into And Proce Osite Direc ND Along On-Ramp To Eet, Into Sc	MAIN ROAD, INTO THE M1 WHICH BEBOMCES HIGGINSON SOUTH COAST ROAD, INTO M7, INTO UMBILO ROAD, INTO EED TO CANNONGATE TAXI RANK, AND RETURN TO KWANDE- TION. DLD RICHMOND ROAD (MR518 WHICH BECOMES MR468), TURN THE N3, TURN RIGHT ONTO THE N3 AND PROCEED ALONG THE LUDIERS' WAY, RIGHT INTO QUEEN STREET, INTO PINE STREET, ATE TAXI RANK, AND RETURN TO KWANDE-NGEZI TAXI RANK

		transport		GAZETTE
2		Department:		LGKZNG49-2023-MAR
4	AND	Transport Province of KwaZulu-Natal		REGION: ALL
1)	Application Nur	nber: APP0151662	2)	Gazette Number: LGKZNG49-2023-MAR
3)	Applicant: SP D ID NO. 85091754 Association: ZA		4)	Applicant Address: P.O BOX12482 MURCHISON
5)	Existing Licence ID NO. NOT APP	<b>e Holder:</b> NOT APPLICABLE PLICABLE	6)	4250 Existing Licence Holder Address: NOT APPLICABLE
7)		ion: NEW OPERATING LICENCE	8)	Operating Licence Number: NOTAVAILABLE
9) 11)	Vehicle Type: M Region: UGU-O		10)	1 X 15 (SEATED) + 0 (STANDING)
12.1	KZPRERC28080	06 - PORT SHEPSTONE TO DURBAN		
	INTO REYNOLD PROCEED ALOM AMANZIMTOTI A AT ISIPINGO, RE ALONG M4 AND RANK 61A ON B RETURN ROUTE FROM APPROVI	ED TAXI RANK PORT SHEPSTONE PROCEED ALONG RYD S STREET PROCCED AND TURN LEFT INTO CONNER STF IG R102 AFTER MHLUNGWA BRIDGE TURN RIGHT TO JOI ND TURN LEFT INTO M4, PROCEED ALONG N2 AND TURI EUNION, MEGA CITY, WEMA AND PROCEED ALONG ANF " CROSS SMITH (ANTON LEMBEDE STREET), CROSS WES ROOK STREET OFF-LOAD PASSENGERS. :: ED TAXI RANK 61A BROOK STREET PROCEED AND JOIN "	REET, PROC IN N2, PROC N LEFT INTO TURN RIGHT T STREET ( WEST STRE	TURN LEFT INTO DENIS SHEPSTONE STREET AND TURN RIGHT EED AND TURN RIGHT INTO AIKEN STREET JOIN R102 NORTH, SEED ALONG AND PASS SCOTTBURGH, PASS UMKOMAAS, PASS 0 M4 OR TURN LEFT INTO JOINER ROAD, PROCEED AND OFF-LOAD I INTO HIMALAYA ROAD AND TURN LEFT JOIN M4 PROCEED DR PIXLEY KASEME) AND JOIN BROOK STREET, PROCEED TO ET (DR PIXLEY KASEME) AND PROCEED TURN RIGHT INTO BROAD
	ALONG N2 PASS STREET LEFT IN STREET, PROCE	SUMTHWALUME, PROCEED TURN LEFT INTO R102, PRO ITO CONNOR STREET AND TURN RIGHT INTO REYNOLD EED TO APPROVED TAXI RANK PORT SHEPSTONE. NO F	CEED PASS STREET TU	I LEFT TO M4 SOUTH PROCEED AND JOIN N2 SOUTH, PROCEED HIBBERDENE PROCEED ALONG R102 TURN RIGHT INTO AIKEN RN LEFT INTO DENIS SHEPSTONE TURN RIGHT INTO RYDER N THE ROAD BEFORE DESTINATION.
12.2	FORWARD ROU FROM PORT SH IZINGOLWENI, H RIGHT INTO UM RETURN: FROM APPROVE TSOLO, QUMBU	EPSTONE TAXI RANK TURN RIGHT INTO MANDELA DRIVI IARDING, LEFT INTO N2 PASS KOKSTAD, PASS MT AYLIF TATA TAXI RANK. ED TAXI RANK IN UMTATA TURN LEFT INTO MADEIRA STI	F, QUMBU, <sup>-</sup> REET TURN IISTON, BOE	ISOLO, MT FRERE PROCEED TO UMTATA INTO MADEIRA STREET RIGHT INTO N2 PROCEED ALONG N2 PASS MOUNT FRERE, BOYI AND PROCEED, TURN LETT INTO MANDELA DRIVE, PROCEED
12.3	_	04 - PORT SHEPSTONE TO JOHANNESBURG		
	FROM APPROVE INTO REYNOLD INTO N2 PROCE	ED TAXI RANK IN PORT SHEPSTONE PROCEED ALONG R S STREET, TURN LEFT INTO CONNOR STREET TURN RIG	IHT INTO AII GHT INTO N	ET TURN LEFT INTO DENIS SHEPSTON STREET AND TURN RIGHT KEN STREET, TURN LEFT INTO R102 PROCEED AND TURN RIGHT 3, PROCEED PASS MONTROSE GARAGE, PROCEED PASS S STREET INTO TAXI RANK IN JOHANNESBURG.
	FROM APPROVE N3 AND TURN R TURN RIGHT IN INTO RYDER ST	IGHT INTO R603 TO UMBUMBULU TURN RIGHT INTO N2, TO AIKEN STREET TURN LEFT INTO CONNOR STREET RI REET PROCEED TO APPROVED TAXI RANK IN PORT SHE	PROCCED A GHT INTO R	RG PROCEED TO N3, PROCEED TO PIETERMARITZBURG ALONG ALONG AND TURN LEFT INTO R102 PASS HIBBERDENE, PROCEED IEYNOLDS STREET LEFT INTO DENIS SHEPSTONE STREET RIGHT ND OFF-LOAD.
12.4	FORWARD ROU FROM APPROVE TURN RIGHT IN PROCEED AND	ED TAXI RANK IN PORT SHEPSTONE PROCEED ALONG R TO WOOLY STREET AND TURN LEFT INTO CONNOR STRI	EET AND TU	ET TURN LEFT INTO DENIS SHEPSTONE STREET, PROCEED AND IRN RIGHT INTO AIKEN STREET, PROCEED TURN LEFT INTO R102, OAD, PROCEED ALONG, PASS EMALANGENI, PROCEED STRAIGHT
	SOUTH PROCEE CONNOR STREE	D AND PASS EFAFA, MTHWALUME, HIBBERDENE, PROC	EED ALONO	), PROCEED ALONG INTO SEZELA ROAD, TURN RIGHT INTO N2 B R102 TURN RIGHT INTO AIKEN STREET AND TURN LEFT INTO HEPSTONE STREET TURN RIGHT INTO RYDER STREET STRAIGHT
12.5	FORWARD: FROM APPROVE QUALITY STREE AT BHUKUZINI F HOSPITAL PROO RETURN:	T, PROCEED TURN RIGHT INTO OSCAR NERO STREET A ROCEED AND APSS AT NHLEZI, FLAGSTAFF, PLANGWER CEED, TURN LEFT INTO APPROVED TAXI RANK LUSIKISIK	ND TURN L NI, NKONZO (I.	HT INTO NELSON MANDELA DRIVE, PROCEED TURN LEFT INTO EFT N2, PROCEED ALONG R61 NO PICK UP ON THE ROAD, PASS , MAGWAMBU, PHAMATHOU, THANDATHO, SAINT ELIZABETH ROAD, PROCEED ALONG R61 NO PICK UP AT FLAGSTAFF, BIZANA,
	PROCEED AND LEFT INTO R620 N2, PROCEED, 1 AND TURN LEFT CONDITION: TH	PASS AT REBOUDT, LUKHOLO, PELEPELE, SEAVIEW, PO , PASS MARGATE, PASS SHELLY BEACH TURN LEFT INT URN RIGHT INTO OSCAR NERO STREET TURN LEFT INT INTO RYDER STREET INTO APPROVED TAXI RANK POR ERE IS NO PICK UP IN MARGATE ON ROUTE FROM LUSIK	RT EDWARI O R103 IZOT O QUALITY T SHEPSTO	D, TONGASI, SOUTH BROOM TURN RIGHT INTO ALFODAVE TURN ISHA ROAD TURN RIGHT INTO R61 PROCEED AND TURN LEFT INTO STREET, TURN RIGHT INTO NELSON MANDELA DRIVE, PROCEED
12.6	FORWARD: FROM APPROVE QUALITY STREE TURN LEFT INTO	T AND RIGHT INTO NELSON MANDELA DRIVE, PROCEED	OF PASSEN	T INTO NELSON MANDELA DRIVE, PROCEED TURN LEFT INTO T INTO QUALITY STREET AND RIGHT INTO OSCAR NERO STREET, IGERS ON THE ROUTE, PROCEED ALONG R61 PASS SEA VIEW, < IN BIZANA AND OFF-LOAD.
	FROM APPROVE RANK LEFT INTO		AND TURN	UP PASSENGERS BEFORE REACHING PORT SHEPSTONE TAXI LEFT INTO QUALITY STREET, PROCEED TURN RIGHT INTO YED TAXI RANK PORT SHEPSTONE AND OFF-LOAD.



FROM APPROVED TAXI RANK KOKSTAD LEFT INTO HOPE STREET LEFT INTO MAIN ROAD JOIN R56 NO PICK UP ON THE ROAD TURN LEFT INTO N2, PROCEED PASS MURCHISON, BHOBHOYI, MARBURG TURN LEFT INTO NELSON MANDELA DRIVE, TURN LEFT INTO RYDER STREET AND INTO APPROVED TAXI RANK PORT SHEPSTONE AND OFF-LOAD PASSENGERS.

		<b>transport</b> Department: Transport Province of KwaZulu-Natal		GAZETTE LGKZNG49-2023-MAR REGION: ALL
1)	Application Nur	nber: APP0151665	2)	Gazette Number: LGKZNG49-2023-MAR
3)	Applicant: S KH ID NO. 92041563 Association: KV		4)	Applicant Address: A4711 MZILILI ROAD KWA-NDENGEZI
5)	Existing Licence ID NO. 82111556	e Holder: NS KHANYILE 611085	6)	3607 Existing Licence Holder Address: A 4711 MZWILILI ROAD KWA-NDENGEZI DURBAN KWA-ZULU NATAL 3601
7)	Type of applicat	tion: DECEASED TRANSFER	8)	Operating Licence Number: LGKZN1503002752
9)	Vehicle Type: M	IINIBUS	10)	1 X 14 (SEATED) + 0 (STANDING)
11)	Region: DURBA	N WEST		
12.1	FROM KWANDE INTO THE M1, P TURN RIGHT IN KWANDENGEZI ROAD, TURN LE SHEPSTONE RC	ROCEED INTO AND ALONG RICHMOND ROAD, INTO WE TO ANDERSON STREET TAXI RANK IN PINETOWN, AND TO NEW GERMANY AND RETURN: FROM KWANDENGE FT INTO THE M1, PROCEED INTO AND ALONG RICHMC	ESTMEAD AND RETURN TO EZI TAXI RANK DND ROAD, IN ERSON STREE	RICHMOND ROAD (MR518 WHICH BECOMES MR468), TURN LEFT D BACK INTO RICHMOND ROAD, INTO AND ALONG OLD MAIN ROAD, KWANDENGEZI TAXI RANK AND RETURN USING THE SAME ROUTE. IN TOM-TOM ROAD, RIGHT INTO AND ALONG OLD RICHMOND TO AND ALONG OLD MAIN ROAD, INTO CROMPTON STREET, INTO T TAXI RANK ALONG CROMPTON STREET, LAUTH ROAD, INDENGEZI TAXI RANK USING THE SAME ROUTE.
12.2	FROM KWANDE HIGHWAY IN AN WARWICK AVEN NGEZI TAXI RAN 2.2 FROM KWAN LEFT INTO M1, F WESTERN FREE INTO RUSSEL S	I EASTERLY DIRECTION AND PROCEED INTO GRIMSBY IUE, INTO ALICE STREET, LEFT INTO LEOPOLD STREE IK GENERALLY ALONG THE SAME ROOUTE IN THE OPI IDENGEZI TAXI RANK IN TOM-TOM ROAD, RIGHT INTO PROCEED INTO AND ALONG RICHMOND ROAD TO THE WAY (EAST) INTO OLD DUTCH ROAD, INTO ALICE STR	r Road, Into T and Proce Posite Direc And Along On-Ramp To Eet, Into Sc To Cannong	MAIN ROAD, INTO THE M1 WHICH BEBOMCES HIGGINSON SOUTH COAST ROAD, INTO M7, INTO UMBILO ROAD, INTO EED TO CANNONGATE TAXI RANK, AND RETURN TO KWANDE- CTION. OLD RICHMOND ROAD (MR518 WHICH BECOMES MR468), TURN D THE N3, TURN RIGHT ONTO THE N3 AND PROCEED ALONG THE JULIERS' WAY, RIGHT INTO QUEEN STREET, INTO PINE STREET, ATE TAXI RANK, AND RETURN TO KWANDE-NGEZI TAXI RANK

		transport		GAZETTE
		Transport		LGKZNG49-2023-MAR
	AND	Province of KwaZulu-Natal		REGION: ALL
1)	Application Nun	nber: APP0151666	2)	Gazette Number: LGKZNG49-2023-MAR
3)	Applicant: GF N ID NO. 73041355 Association: TH		4)	Applicant Address: P.O BOX 61 HARDING 4680
5)	Existing Licence ID NO. NOT APP	e Holder: NOT APPLICABLE PLICABLE	6)	Existing Licence Holder Address: NOT APPLICABLE
7)	Type of applicat	tion: NEW OPERATING LICENCE	8)	Operating Licence Number: NOTAVAILABLE
9)	Vehicle Type: M		10)	1 X 15 (SEATED) + 0 (STANDING)
11)	Region: UGU-O	GWINI		
12.1	22026D22026D0	0052010 - HARDING TAXI RANK TO EGUGWINI.		
	STREET UNTIL A	ED TAXI RANK IN HARDING TURN LEFT TO FIELD STREET UP APPROACHING THE LIVINGSTONE / HAWKINS STREET INTER IG N2 AND TURN TO THE RIGHT, PROCEED UNTIL YOU TURN UGWINI. OFFLOAD, LOAD AND RETURN ALONG THE FORWAI	SECTIO TO TH	N; TURN RIGHT INTO HAWKINS STREET LEADING TO N2. E LEFT TO UMZIMKULU ROAD AND PROCEED INTO APPROVED
12.2	22026D22026D0	0052011 - HARDING TO KWA-JALI		
	STREET UNTIL A		SECTIO	N; AND TURN RIGHT INTO HAWKINS STREET LEADING TO N2. EFT (WEZA ROAD), PROCEED AGAIN INTO APPROVED TAXI RANK
12.3	FROM APPROVE STREET UNTIL A ALONG N2 AND	APPROACHING THE LIVINGSTONE / HAWKINS STREET INTER	SECTIO	CHING THE INTERSECTION, YOU TURN LEFT INTO LIVINGSTONE N; TURN RIGHT INTO HAWKINS STREET LEADING TO N2. PROCEED WEZI (WEZA ROAD). OFFLOAD, LOAD AND RETURN ALONG THE
12.4	22026D22026D0	0052013 - HARDING TAXI RANK TO WEZA SAWMILL.		
	STREET UNTIL		RSECTI	
12.5	22026D22026D0	0052014 - HARDING TAXI RANK TO KWA MBOTHO.		
	STREET UNTIL	TURN RIGHT (EAST), PROCEED INTO APPROVED TAXI RANK	SECTIO	CHING THE INTERSECTION TURN LEFT INTO LIVINGSTONE N, TURN RIGHT INTO HAWKINS STREET LEADING TO N2. PROCEED MBOTHO. OFFLOAD, LOAD AND RETURN ALONG THE FORWARD
12.6	22026D22026D0	0052015 - HARDING TO SANTOMBE		
	STREET UNTIL A	TURN RIGHT (EAST), PROCEED INTO APPROVED TAXI RANK	FION, TU	CHING THE INTERSECTION, TURN LEFT INTO LIVINGSTONE JRN RIGHT INTO HAWKINS STREET LEADING TO N2. PROCEED FOMBE. OFFLOAD, LOAD AND RETURN ALONG THE FORWARD
12.7	22026D22026D0	0052016 - HARDING TAXI RANK TO NYUSWA.		
	STREET UNTIL Y PROCEED ALON	ED TAXI RANK IN HARDING TURN LEFT TO FIELD STREET UP YOU APPROACH THE LIVINGSTONE / HAWKINS STREET INTE IG N2 AND TURN RIGHT (EAST), PROCEED INTO APPROVED TE IN REVERSE.	RSECTI	CHING THE INTERSECTION, YOU TURN LEFT INTO LIVINGSTONE DN; TURN RIGHT INTO HAWKINS STREET LEADING TO N2. NK IN NYUSWA. OFFLOAD, LOAD AND RETURN ALONG THE
12.8	22026D22026D0	0052018 - HARDING TO NGUNJINI		
	STREET UNTIL Y	YOU APPROACH THE LIVINGSTONE / HAWKINS STREET INTE	RSECTI THE RIG	HT AT SINGISI ROAD AND PROCEED INTO APPROVED TAXI RANK
12.9	22026D22026D0	0052019 - HARDING TO KWA-GQIGQA		
	UNTIL APPROAD		I, TURN TO THE	
12.10	22026D22026D0	0052020 - HARDING TO KWAMACHI		
	LEFT INTO LIVIN ROAD UNTIL YO	IGSTONE STREET UNTIL YOU APPROACH THE LIVINGSTONE	/ HAW	G THE LIVINGSTONE / FIELD STREET INTERSECTION, YOU TURN INS STREET YOU TURN TO THE LEFT AND PROCEED WITH BIZANA O APPROVED TAXI RANK. OFFLOAD, LOAD AND RETURN ALONG

		transport		GAZETTE
Q		Department:		LGKZNG49-2023-MAR
4		Transport Province of KwaZulu-Natal		REGION: ALL
1)	Application Nun	nber: APP0151668	2)	Gazette Number: LGKZNG49-2023-MAR
3)	Applicant: GF M ID NO. 73041355 Association: TH		4)	Applicant Address: P.O BOX 61 HARDING 4680
5)	Existing Licence ID NO. NOT APP	e Holder: NOT APPLICABLE PLICABLE	6)	Existing Licence Holder Address: NOT APPLICABLE
7)	Type of applicat	ion: NEW OPERATING LICENCE	8)	Operating Licence Number: NOTAVAILABLE
9)	Vehicle Type: M	INIBUS	10)	1 X 15 (SEATED) + 0 (STANDING)
11)	Region: UGU-O	GWINI		
12.1	22026D22026D0	0052010 - HARDING TAXI RANK TO EGUGWINI.		
	STREET UNTIL A	APPROACHING THE LIVINGSTONE / HAWKINS STREET INTI	ERSECTIC RN TO TH	E LEFT TO UMZIMKULU ROAD AND PROCEED INTO APPROVED
12.2	22026D22026D0	0052011 - HARDING TO KWA-JALI		
	STREET UNTIL A	APPROACHING THE LIVINGSTONE / HAWKINS STREET INTI	ERSECTIC TO THE L	CHING THE INTERSECTION, TURN LEFT INTO LIVINGSTONE N; AND TURN RIGHT INTO HAWKINS STREET LEADING TO N2. EFT (WEZA ROAD), PROCEED AGAIN INTO APPROVED TAXI RANK N REVERSE.
12.3	FROM APPROVE STREET UNTIL A ALONG N2 AND	APPROACHING THE LIVINGSTONE / HAWKINS STREET INTI	ERSECTIC	CHING THE INTERSECTION, YOU TURN LEFT INTO LIVINGSTONE N; TURN RIGHT INTO HAWKINS STREET LEADING TO N2. PROCEED WEZI (WEZA ROAD). OFFLOAD, LOAD AND RETURN ALONG THE
12.4	22026D22026D0	0052013 - HARDING TAXI RANK TO WEZA SAWMILL.		
	STREET UNTIL Y	/OU APPROACH THE LIVINGSTONE / HAWKINS STREET IN IG N2 AND TURN LEFT (WEZA ROAD) INTO APPROVED TA>	TERSECTI	CHING THE INTERSECTION, TURN LEFT INTO LIVINGSTONE ON; TURN RIGHT INTO HAWKINS STREET LEADING TO N2. SAWMILL. OFFLOAD, LOAD AND RETURN ALONG THE FORWARD
12.5	22026D22026D0	0052014 - HARDING TAXI RANK TO KWA MBOTHO.		
	STREET UNTIL A	APPROACHING THE LIVINGSTONE / HAWKINS STREET INTI TURN RIGHT (EAST), PROCEED INTO APPROVED TAXI RAI	ERSECTIC	CHING THE INTERSECTION TURN LEFT INTO LIVINGSTONE N, TURN RIGHT INTO HAWKINS STREET LEADING TO N2. PROCEED MBOTHO. OFFLOAD, LOAD AND RETURN ALONG THE FORWARD
12.6	22026D22026D0	0052015 - HARDING TO SANTOMBE		
	STREET UNTIL A	APPROACHING LIVINGSTONE / HAWKINS STREET INTERSE TURN RIGHT (EAST), PROCEED INTO APPROVED TAXI RAI	ECTION, T	CHING THE INTERSECTION, TURN LEFT INTO LIVINGSTONE JRN RIGHT INTO HAWKINS STREET LEADING TO N2. PROCEED TOMBE. OFFLOAD, LOAD AND RETURN ALONG THE FORWARD
12.7	22026D22026D0	0052016 - HARDING TAXI RANK TO NYUSWA.		
	STREET UNTIL	(OU APPROACH THE LIVINGSTONE / HAWKINS STREET IN IG N2 AND TURN RIGHT (EAST), PROCEED INTO APPROVE	TERSECTI	CHING THE INTERSECTION, YOU TURN LEFT INTO LIVINGSTONE ON; TURN RIGHT INTO HAWKINS STREET LEADING TO N2. NK IN NYUSWA. OFFLOAD, LOAD AND RETURN ALONG THE
12.8	22026D22026D0	0052018 - HARDING TO NGUNJINI		
	STREET UNTIL PROCEED ALON IN NGUNGINI. O	(OU APPROACH THE LIVINGSTONE / HAWKINS STREET IN IG N2 AND TURN LEFT AND PROCEED UNTIL YOU TURN T( FFLOAD, LOAD AND RETURN ALONG THE FORWARD ROU	TERSECTI O THE RIG	CHING THE INTERSECTION, YOU TURN LEFT INTO LIVINGSTONE ON; TURN RIGHT INTO HAWKINS STREET LEADING TO N2. HT AT SINGISI ROAD AND PROCEED INTO APPROVED TAXI RANK ERSE.
12.9	22026D22026D0	0052019 - HARDING TO KWA-GQIGQA		
	UNTIL APPROAD		ON, TURN RN TO THI	
12.10	22026D22026D0	0052020 - HARDING TO KWAMACHI		
	LEFT INTO LIVIN ROAD UNTIL YO	IGSTONE STREET UNTIL YOU APPROACH THE LIVINGSTO	NE / HAW	G THE LIVINGSTONE / FIELD STREET INTERSECTION, YOU TURN INS STREET YOU TURN TO THE LEFT AND PROCEED WITH BIZANA D APPROVED TAXI RANK. OFFLOAD, LOAD AND RETURN ALONG

		<b>transport</b> Department: Transport <b>Province of KwaZulu-Natal</b>		GAZETTE LGKZNG49-2023-MAR REGION: ALL
1)	Application Numb	per: APP0151670	2)	Gazette Number: LGKZNG49-2023-MAR
3)	Applicant: SG MA ID NO. 690108564 Association: BER		4)	Applicant Address: P.O. BOX 397 BERGVILLE KWA-ZULU NATAL 3350
5)	Existing Licence ID NO. NOT APPL	Holder: NOT APPLICABLE ICABLE	6)	Existing Licence Holder Address: NOT APPLICABLE
7)	Type of application	on: NEW OPERATING LICENCE	8)	Operating Licence Number: NOTAVAILABLE
9)	Vehicle Type: MINIBUS		10)	1 X 15 (SEATED) + 0 (STANDING)
11)	Region: UTHUKE	LA		
12.1	FROM ZWELISHA JOIN P288, TURN			SERVE B AND RETURN, JOIN D1378, TURN RIGHT TO D1379 AND AM, TURN LEFT TO WEST STREET, LEFT TO BERGVILLE TAXI RANK,

2		<b>transport</b> Department: Transport Province of KwaZulu-Natal		GAZETTE LGKZNG49-2023-MAR REGION: ALL
1)	Application Nur	nber: APP0151671	2)	Gazette Number: LGKZNG49-2023-MAR
3)	Applicant: S KH ID NO. 92041563 Association: KV		4)	Applicant Address: A4711 MZWILILI ROAD KWA-NDENGEZI DURBAN 3607
5)	Existing Licence ID NO. 82111556	e Holder: NS KHANYILE 611085	6)	Existing Licence Holder Address: A 4711 MZWILILI ROAD KWA-NDENGEZI DURBAN KWA-ZULU NATAL 3601
7)	Type of applicat	tion: DECEASED TRANSFER	8)	Operating Licence Number: LGKZN1503000444
9)	Vehicle Type: M	IINIBUS	10)	1 X 15 (SEATED) + 0 (STANDING)
11)	Region: DURBA	N WEST		
12.1	FROM KWANDE INTO THE M1, P TURN RIGHT IN KWANDENGEZI ROAD, TURN LE SHEPSTONE RC	ROCEED INTO AND ALONG RICHMOND ROAD, INTO WE TO ANDERSON STREET TAXI RANK IN PINETOWN, AND TO NEW GERMANY AND RETURN: FROM KWANDENGE FT INTO THE M1, PROCEED INTO AND ALONG RICHMO	STMEAD ANI RETURN TO ZI TAXI RANK ND ROAD, IN RSON STREE	RICHMOND ROAD (MR518 WHICH BECOMES MR468), TURN LEFT D BACK INTO RICHMOND ROAD, INTO AND ALONG OLD MAIN ROAD, KWANDENGEZI TAXI RANK AND RETURN USING THE SAME ROUTE. IN TOM-TOM ROAD, RIGHT INTO AND ALONG OLD RICHMOND TO AND ALONG OLD MAIN ROAD, INTO CROMPTON STREET, INTO T TAXI RANK ALONG CROMPTON STREET, LAUTH ROAD, INDENGEZI TAXI RANK USING THE SAME ROUTE.
12.2	FROM KWANDE HIGHWAY IN AN WARWICK AVEN NGEZI TAXI RAN 2.2 FROM KWAN LEFT INTO M1, F WESTERN FREE INTO RUSSEL S	I EASTERLY DIRECTION AND PROCEED INTO GRIMSBY NUE, INTO ALICE STREET, LEFT INTO LEOPOLD STREET IX GENERALLY ALONG THE SAME ROOUTE IN THE OPP IDENGEZI TAXI RANK IN TOM-TOM ROAD, RIGHT INTO / PROCEED INTO AND ALONG RICHMOND ROAD TO THE WAY (EAST) INTO OLD DUTCH ROAD, INTO ALICE STRI	ROAD, INTO AND PROCE OSITE DIREC AND ALONG ON-RAMP TO EET, INTO SO	MAIN ROAD, INTO THE M1 WHICH BEBOMCES HIGGINSON SOUTH COAST ROAD, INTO M7, INTO UMBILO ROAD, INTO SEED TO CANNONGATE TAXI RANK, AND RETURN TO KWANDE- TION. OLD RICHMOND ROAD (MR518 WHICH BECOMES MR468), TURN D THE N3, TURN RIGHT ONTO THE N3 AND PROCEED ALONG THE JULIERS' WAY, RIGHT INTO QUEEN STREET, INTO PINE STREET, ATE TAXI RANK, AND RETURN TO KWANDE-NGEZI TAXI RANK

#### CONTINUES ON PAGE 130 OF BOOK 2

Printed by and obtainable from the Government Printer, Bosman Street, Private Bag X85, Pretoria, 0001. Contact Centre Tel: 012-748 6200. eMail: info.egazette@gpw.gov.za Publications: Tel: (012) 748 6053, 748 6061, 748 6065

This gazette is also available free online at www.gpwonline.co.za



KwaZulu-Natal Province KwaZulu-Natal Provinsie

Isifundazwe saKwaZulu-Natali

## Provincial Gazette • Provinsiale Koerant • Igazethi Yesifundazwe


(Registered at the post office as a newspaper) • (As 'n nuusblad by die poskantoor geregistreer) (Irejistiwee njengephephandaba eposihhovisi)

Vol: 17

PIETERMARITZBURG 6 APRIL 2023 6 APRIL 2023

No: 2526

PART 2 OF 2



not be held responsible for the quality of "Hard Copies" or "Electronic Files' submitted for publication purposes



		transport		GAZETTE	
23		Department:			
		Transport		LGKZNG49-2023-MAR	
	ALLER BALL	Province of KwaZulu-Natal		REGION: ALL	
1)	Application Nur	nber: APP0151673	2)	Gazette Number: LGKZNG49-2023-MAR	
3)	Applicant: MS G ID NO. 6308265		4)	Applicant Address: MTWALUME COMBINED SCHOOL	
		DLOQOLO TAXI ASSOCIATION		PRIVATE BAG 533 UMZINTO	
5)	Existing Licenc	e Holder: NOT APPLICABLE	6)	4200 Existing Licence Holder Address:	
5)	ID NO. NOT APP		0)	NOT APPLICABLE	
1			8)	Operating Licence Number: NOTAVAILABLE	
	Vehicle Type: N Region: UGU-O		10)	1 X 15 (SEATED) + 0 (STANDING)	
11)		0056319 - UMZINTO TO QOLOQOLO			
12.1		ED TAXI RANK LOAD AND PROCEED WITH P197 AND PR			
12.2		0056323 - PORT SHEPSTONE TO QOLOQOLO	OCLED WITH		
	FROM APPROVI	ED TAXI RANK LOAD AND PROCEED WITH R102 PROCE	ED SPOFU R	DAD TO LELLAS DRIFT 5 TO QOLOQOLO LOCATION.	
12.3	_	0056333 - NOMOYI TO UMZINTO			
	FROM APPROVI	ED TAXI RANK LOAD AND PROCEED WITH D955 TO LELL	OS DRIFT 5	PROCEED WITH D955 TO HELLOS TO UMZINTO TAXI RANK.	
12.4	2206LS2206LS0	0056318 - EMADUNGENI TO DURBAN.			
	TAXI RANK DRC ISIPINGO THRO	IP OFF ONLY PROCEED WITH P22 PROCEED WITH P23 F UGH JOYNER ROAD PROCEED WITH M35 DROP OFF ON	ROAD VIA SC	TH ROAD P75 PICK UP PROCEED WITH ROAD P197 VIA UMZINTO OTBURGH DROP OFF ONLY PROCEED WITH N2 FREEWAY VIA D WITH M35 DROP OFF ONLY PROCEED WITH PROSPECTON ROAD BAAN RANK DROP OFF AND LOAD BACK TO EMADUNGENI.	
12.5	2206LS2206LS0	0056320 - DURBAN TO QOLOQOLO.			
	FROM APPROVI	E TAXI RANK LOAD AND PROCEED WITH M4 PROCEED V	WITH N2 SOU	TH AND PROCEED WITH P197 TO P75 AND QOLOQOLO GET TO	
12.6	2206LS2206LS0	0056322 - TURTON TO QOLOQOLO.			
		ED TAXI RANK LOAD AND PROCEED TO SPOFU ROAD P	ROCEED WIT	H LELLOS DRIFT 5 TO QOLOQOLO LOCATION.	
12.7		0056324 - DURBAN TO NOMOYI			
		ED TAXI RANK LOAD AN PROCEED N2 SOUTH AND PRO I LELLOS DRIFT 5 TO D955 TO NOMOYI LOCATION.	CEED WITH N	14 PROCEED N2 SOUTH AND PROCEED WITH P197 TO P75 AND	
12.8	2206LS2206LS0	0056325 - DURBAN TO EMADUNGENI			
		ED TAXI RANK LOAD AND PROCEED WITH M4 PROCEED I ROAD TO MADUNGENI AREA.	WITH N2 SC	UTH PROCEED WITH P197 TO P75 PROCEED WITH UMGAI ROAD	
12.9	2206LS2206LS0	0056328 - DADENI TO DURBAN			
		ED TAXI RANK LOAD AND PROCEED WITH D955 PROCEE RWICK AVENUE.	ED LELLOS D	RIFT TO P75 PROCEED WITH N2 NORTH PROCEED WITH M4	
12.10	2206LS2206LS0	0056329 - HYMAN TO TURTON			
	FROM APPROVI	ED TAXI LOAD PROCEED WITH LELLOS DRIFT 5 PROCE	EWD WITH SI	POFU ROAD TO TURTON LOCATION.	
12.11	2206LS2206LS0	0056330 - LELLOS DRIFT TO TURTON			
12.12		ED TAXI RANK LOAD PROCEED WITH LELLOS DRIFT 5 TO 0056331 - LELLOS DRIFT TO DURBAN	O SPOFU RO	AD PROCEED TO TURTON LOCATION.	
		ED TAXI RANK AND PROCEED EITH LELLOS DRIFT 5 PRO ROCEED WITH M4 TO WARWICK TAXI RANK.	OCEED WITH	D955 BHOBHWENI LOATION PROCEED TO R102 PROCEED WITH	
12.13		0056332 - EMADUNGENI TO UMGOHA			
	FROM APPROVI	ED TAXI RANK LOAD AND PROCEED WITH MADUNGENI	ROAD PROC	EED WITH P75 TO P197 PROCEED TO UMHOHA TAXI RANK.	
12.14	2206LS2206SH1	0056326 - QOLOQOLO TO SCOTTBURGH			
	FROM APPROVI TAXI RANK.	ED TAXI RANK LOAD PROCEED WITH P75 PICK UP PROC	CEED WITH P	197VIA UMZINTO PROCEED WITH P22 TO P23 TO SCOTTBURGH	
12.15	2206SH2206LS1	0056327 - SCOTTBURGH TO QOLOQOLO			
		ED TAXI TRANK LOAD PROCEED WITH P23 TO P22 PROC	CEED WITH P	197 TO P75 TO QOLOQOLO LOACTION.	
12.16		10055990 - QOLOQOLO TO UMZINTO.			
12.17		LO TAXI RANK PICK UP AND PROCEED WITH ROAD P75 10055993 - QOLOQOLO TO PORT SHEPSTONE	JOINING UM	ZINTO TAXI RANK DIRECT AND RETURN.	
12.17					
	FROM QOLOQOLO PROCEED WITH P75 PICK AND PROCEED WITH LELLOS DRIFT 5 PICK UP AND PROCEED WITH SPOFU ROAD PICK UP AND PROCEED WITH R102 DIRECT TO PORT SHEPSTONE RANK AND LOAD BACK TO QOLOQOLO.				



## transport

Department: Transport **Province of KwaZulu-Natal** 

### GAZETTE LGKZNG49-2023-MAR

**REGION: ALL** 

	FROM QOLOQOLO TAXI RANK PICK UP AND PROCEED WITH P197 ROAD, FROM P19 TO N2 FREEWAY PROCEEDING TO DURBAN JOYNER ROAD DROP OFF ONLY PROCEED TO M35 ROAD DROP OFF ONLY PROCEED WITH PROSPECTON ROAD JOINING OLD MAIN ROAD ISIPINGO JOINING M35 DROP OFF ONLY PROCEED TO R102 DROP OFF ONLY PROCEED WITH HIMALAYA ROAD DROP OFF ONLY PROCEED TO M4 FREEWAY TO DURBAN RANK IN WARWICK AVENUE AND RETURN USING M4 FREEWAY BACK TO N2 DIRECT AND RETURN TO KWA QOLOQOLO.
12.19	2209WC2206LS00055995 - NOMOYI TO DURBAN
	FROM NOMOYI /SNAGQU PICK UP AND PROCEED WITH D955 ROAD PICK UP PROCEED WITH LELLOS DRIFT 5 PICK UP A PROCEED WITH ROAD P75 PICK UP AND PROCEED WITH ROAD P197 INTO UMZINTO TAXI RANK, DROP OFF ONLY WITH ROAD P22 JOIN P23 ROAD INTO SCOTTBURGH TAXI RANK DROP OFF ONLY PROCEED WITH N2 FREEWAY INTO ISIPINGO DROP OFF ONLY, PROCEED WITH JOYNER ROADE DROP OFF ONLY PROCEED WITH M35 DROP OFF ONLY, CROSS PROSPECTON ROAD WITH RANA ROAD DROP OFF ONLY PROCEED WITH M35 DROP OFF ONLY CROSS PROSPECTON ROAD WITH RANA ROAD DROP OFF ONLY PROCEED.
12.20	2209WC2209WC00055992 - QOLOQOLO TO TURTON
	FROM QOLOQOLO PROCEED WITH P75 PICK UP AND PROCEED WITH LELLOS DRIFT 5 PICK UP PROCEED WITH SPOFU ROAD PICK UP AND PROCEED TO TURTON RANK AND LOAD BACK TO QOLOQOLO.

		<b>transport</b> Department: Transport Province of KwaZulu-Natal		GAZETTE LGKZNG49-2023-MAR REGION: ALL
1)	Application Num	<b>1ber:</b> APP0151675	2)	Gazette Number: LGKZNG49-2023-MAR
3)	Applicant: NB N ID NO. 57040353 Association: TU		4)	Applicant Address: P.O BOX 79 TUGELA FERRY 3010
5)	Existing Licence ID NO. NOT APP	• Holder: NOT APPLICABLE ·LICABLE	6)	Existing Licence Holder Address: NOT APPLICABLE
7)	Type of applicat	ion: NEW OPERATING LICENCE	8)	Operating Licence Number: NOTAVAILABLE
9)	Vehicle Type: M	INIBUS	10)	1 X 15 (SEATED) + 0 (STANDING)
11)	Region: UMZINY	ΆΤΗΙ		
12.1	STATION, CARR		OTS, TURN L	/ R33 PASS CWAKA, PASS POMEROY, PASS HELPMEKAAR POLICE EFT INTO WILSON STREET, TURN WITH VICTORIA STREET, THEN ITH PASSENGERS USING THE SAME ROUTE.
12.2	FROM APPROVE	1052777 - TUGELA FERRY TO PIETERMARITZBURG ED TAXI RANK IN TUGELA FERRY INTO R33 PASS GREYT SURG TAXI RANK, RETURN ALONG FORWARD ROUTE IN		NEW HANOVER INTO OLD GREYTOWN ROAD INTO
12.3	FROM APPROVE			ASTLE PASS VOLKSRUST, STANDERTON PASS BALFOUR INTO IND RETURN ALONG THE FORWARD ROUTE IN RESERVE.
12.4		0052780 - TUGELA FERRY TO GREYTOWN ED TAXI RANK IN TUGELA FERRY INTO R33 ROADS, PAS	S KEATES D	RIFT - INTO GREYTOWN TAXI RANK RETURN ALONG THE SAME
12.5		0052781 - TUGELA FERRY TO POMEROY ED TAXI RANK IN TUGELA FERRY INTO R33 AND PROCEE	ED TO POME	ROY TAXI RANK, RETURN ALONG THE SAME ROUTE.
12.6	FROM APPROVE			NEW HANOVER INTO OLD GREYTOWN ROAD INTO N3 DROP OFF IND LOAD PASSENGERS, RETURN ALONG THE FORWARD ROUTE
12.7	MHLANGANE, PA			IRN RIGHT INTO P280 PASS MSHAYEZAFE, PASS MBABANE,PASS JRN LEFT INTO VALLEY STREET AND TURN RIGHT INTO TAXI RANK
	WE PICK AND DE	ROP PASSENGERS TO AND FROM.		

ð		transport Department:		GAZETTE LGKZNG49-2023-MAR
4		Transport Province of KwaZulu-Natal		REGION: ALL
1)	Application Num	iber: APP0151676	2)	Gazette Number: LGKZNG49-2023-MAR
<b>1</b>	Applicant: NL GG ID NO. 84021655 Association: ZA		4)	Applicant Address: WARD 20 BHOBHOYI LOCATION PORT SHEPSTONE
	Existing Licence ID NO. NOT APP	Holder: NOT APPLICABLE LICABLE	6)	4240 Existing Licence Holder Address: NOT APPLICABLE
7)	Type of applicati	ion: NEW OPERATING LICENCE	8)	Operating Licence Number: NOTAVAILABLE
1	Vehicle Type: MI		10)	1 X 15 (SEATED) + 0 (STANDING)
11)	Region: UGU-OG	GWINI	-	
12.1	22067A22067A00	051981 - PORT SHEPSTONE TO MBOTSHE		
		EPSTONE APPROVED TAXI RANK INTO RYDER STREET T REA. OFF LOAD AND RETURN ALONG FORWARD ROUTE		INTO PORT SHEPSTONE OLD MAIN ROAD CR 107 AND PROCEED
12.2	22067A22067A00	051983 - PORT SHEPSTONE TO MGANKA		
	ALONG R107 ANI REVERSE.	D PASS BHOBHOYI TURN LEFT INTO D1014 AND PROCES		INTO PORT SHEPSTONE OLD MAIN ROAD CR 107 PROCEED NKA. OFF LOAD, LOAD AND RETURN ALONG FORWARD ROUTE IN
12.3	KZPRERC271706	2 - MURCHISON (REHOBOTH) TO PORT SHEPSTONE		
	REHOBOTH AND ALONG THE WAY AND TURN PROC RYDER STREET CROSS R102 ANI MANDELA DRIVE DESCRIBED.	RETURN BACK INTO MAIN HARDING ROAD PROCEED T (TURN RIGHT INTO RYDER STREET ANOTHER RIGHT IN SEED TO PASS MARBURG AND TURN LEFT INTO NELSON ANOTHER RIGHT INTO DENNIS SHEPSTONE ROAD AND D TURN LEFT INTO SINCLAIR ROAD PICK AND DROP INT THEN RIGHT INTO RYDER STREET PROCEED INTO POP INTO POP	O MARBURO TO DENNIS N MANDELA LEFT INTO O ORIBI PLA	RIGHT INTO D412 ESPERANZER DRIVE PICK AND DROP TO 6 AND TURN LEFT INTO NELSON MANDELA DRIVE PICK AND DROP SHEPSTONE ROAD AND LEFT INTO CORNER STREET PROCEED DRIVE PICK AND DROP ALONG THE WAY TURN RIGHT INTO CORNER STREET PROCEED AND TURN RIGHT INTO BAZLEY VZA THEN PROCEED INTO AIKEN STREET TURN LEFT ON NELSON DNE TAXI RANK AND RETURN BACK USING THE SAME ROUTES AS
12.4	KZPRERC271711	1 - MURCHISON (ORIBI FLATS) TO PORT SHEPSTONE		
		ON TAXI RANK TURN LEFT INTO MAIN HARDING ROAD A JRN AND TURN LEFT INTO MAIN HARDING ROAD PROCE		EFT INTO P262 ORIBI FLATS PICK AND DROP PROCEED TO IDWALA BURG TURN LEFT TO NELSON MANDELA DRIVE.
12.5	KZPRERC271716	0 - MURCHISON (MADAKANE) TO PORT SHEPSTONE		
	WAY AND RETUR DRIVE PICK AND STREET PROCER PROCEED INTO	RN BACK INTO HARDING MAIN ROAD TURN RIGHT PROC DROP ALONG THE WAY TURN RIGHT INTO RYDER STRI ED AND TURN RIGHT INTO BAZLEY CROSS R102 AND TU	EED INTO M EET ANOTH RN LEFT IN	INTO D1098 INTO MADAKANE AREA PICK AND DROP ALONG THE LARBURG PICK AND DROP. TURN LEFT INTO NELSON MANDELA ER RIGHT INTO DENNIS SHEPSTONE ROAD LEFT INTO CORNER TO SINCLAIR ROAD PICK AND DROP INTO ORIBI PLAZA THEN HT IN RYDER STREET PROCEED INTO PORT SHEPSTONE TAXI
12.6	KZPRERC271720	9 - MURCHISON (JESUS) TO PORT SHEPSTONE		
	AND DROP INTO PICK AND DROP STREET PROCEI PROCEED INTO	SASTI ROAD AND TURN LEFT INTO DAIRY ROAD CROSS ALONG THE WAY TURN RIGHT INTO RYDER STREET AN ED AND TURN RIGHT INTO BAZLEY CROSS R102 AND TU	9464 INTO OTHER RIG RN LEFT IN	EFT INTO KWANGWABE PROCEEDING INTO JESUS LOCATION PICK PROTEA ROAD THEN TURN LEFT INTO NELSON MANDELA DRIVE HT INTO DENNIS SHEPSTONE ROAD AND LEFT INTO CORNER TO SINCLAIR ROAD PICK AND DROP INTO ORIBI PLAZA THEN IT INTO RYDER STREET PROCEED INTO PORT SHEPSTONE TAXI
12.7	KZPRERC271725	8 - MURCHISON TO (MBOTSHA) TO PORT SHEPSTONE (	ALTERNATI	/E)
	PASSING MGAN DROP ALONG TH PROCEED AND T INTO AIKEN STR	KA AND TURN BACK INTO MAIN HARDING ROAD PROCEE IE WAY TURN RIGHT INTO RYDER STREET ANOTHER RII TURN RIGHT INTO BAZLEY CROSS R102 AND TURN LEFT	ED INTO MA GHT INTO D INTO SINCI	GHT INTO D1014 PICK AND DROP PROCEED INTO MBOTSHA RBURG TURN LEFT INTO NELSON MANDELA DRIVE AND PICK AND ENNIS SHEPSTONE ROAD AND LEFT INTO CORNER STREET AIR ROAD PICK AND DROP INTO ORIBI PLAZA THEN PROCEED DER STREET PROCEED INTO PORT SHEPSTONE TAXI RANK AND
12.8	KZPRERC271730	7 - MURCHISON TO IZINGOLWENI		
	INTO IZINGOLWE	NI AND RIGHT P284 IZINGOLWENI TAXI RANK. RETURN		ONG MAIN HARDING ROAD DROP ALONG THE WAY TURN LEFT NO PASSENGER USING THE SAME ROUTES AS DESCRIBED.
12.9	KZPRERC271735	6 - MURCHISON TO PORT SHEPSTONE		
	MASHEMBENI, G MANDELA DRIVE INTO CORNER S PLAZA THEN PRO	ANYAZA, NDUNENI, NOBAMBA, JOJI, ABC, NGWABE, NYE PICK AND DROP ALONG THE WAY TURN RIGHT INTO R TREET PROCEED AND TURN RIGHT INTO BAZLEY CROS OCEED INTO AIKEN STREET TURN LEFT ON NELSON MA IRN BACK USING THE SAME ROUTES AS DESCRIBED	ENYEZI, MEI YDER STRE S R102 AND	OP MAVESHE, CROSS ROADS, NKONKA, KWASTHOLE, KING, ALEWOOD, MARBURG PROCEED ALONG TURN LEFT INTO NELSON ET ANOTHER RIGHT INTO DENNIS SHEPSTONE ROAD AND LEFT TURN LEFT INTO SINCLAIR ROAD PICK AND DROP INTO ORIBI VE THEN RIGHT INTO RYDER STREET PORT SHEPSTONE TAXI
12.10	KZPRERC271740	5 - MURCHISON (ILLOVO MILLS) TO PORT SHEPSTONE		
	PROCEED INTO PROCEED INTO STREET ANOTHE AND TURN LEFT	ILLOVO MILLS AND TURN LEFT INTO PELICAN ROAD AND REYNOLDS STREET AND TURN RIGHT INTO NELSON MA ER RIGHT INTO DENNIS SHEPSTONE ROAD AND LEFT IN	D TURN RIG NDELA DRI' TO CORNEF A THEN PRO	RBURG PICK AND DROP TURN LEFT INTO LEFT INTO P464 HT INTO ALBERSVILLE ROAD AND LEFT INTO MEMORIAL ROAD VE PICK AND DROP ALONG THE WAY TURN RIGHT INTO RYDER & STREET PROCEED AND TURN RIGHT INTO BAZLEY CROSS R102 OCEED INTO AIKEN STREET TURN LEFT INTO -NELSON MANDELA IANK AND RETURN BACK USING THE SAME ROUTES AS



Department: Transport **Province of KwaZulu-Natal** 

### GAZETTE LGKZNG49-2023-MAR

**REGION: ALL** 

12.11 KZPRERC2717454 - MURCHISON (MKHOLOMBE) TO PORT SHEPSTONE

FROM MURCHISON TAXI RANK TURN LEFT INTO MAIN HARDING ROAD AND TURN LEFT INTO MKHOLOMBE RETURN BACK INTO CROSS MAIN HARDING ROAD INTO PALM ROAD (MERLEWOOD) AND TURN RIGHT (UNKNOWN ROAD) BACK INTO MAIN HARDING ROAD PROCEED TO PASS MARBURG AND TURN LEFT INTO NELSON MANDELA DRIVE PICK AND DROP ALONG THE WAY TURN RIGHT INTO RYDER STREET ANOTHER RIGHT INTO DENNIS SHEPSTONE ROAD AND LEFT INTO CORNER STREET PROCEED AND TURN RIGHT INTO BAZLEY CROSS R102 AND TURN LEFT INTO SINCLAIR ROAD PICK AND DROP INTO ORIBI PLAZA THEN PROCEED INTO AIKEN STREET TURN LEFT ON NELSON MANDELA DRIVE THEN RIGHT INTO RYDER STREET PROCEED INTO PORT SHEPSTONE TAXI RANK AND RETURN BACK USING THE SAME ROUTES AS DESCRIBED.

		<b>transport</b> Department: Transport Province of KwaZulu-Natal		GAZETTE LGKZNG49-2023-MAR REGION: ALL
1)	Application Nun	iber: APP0151677	2)	Gazette Number: LGKZNG49-2023-MAR
3)	Applicant: NB N ID NO. 57040353 Association: TU		4)	Applicant Address: P.O BOX 79 TUGELA FERRY 3010
5)	Existing Licence ID NO. NOT APP	• Holder: NOT APPLICABLE LICABLE	6)	Existing Licence Holder Address: NOT APPLICABLE
7)	Type of applicat	ion: NEW OPERATING LICENCE	8)	Operating Licence Number: NOTAVAILABLE
9)	Vehicle Type: M	INIBUS	10)	1 X 15 (SEATED) + 0 (STANDING)
11)	Region: UMZINY	ΆΤΗΙ		
12.1	STATION, CARR		OBOTS, TURN L	R33 PASS CWAKA, PASS POMEROY, PASS HELPMEKAAR POLICE EFT INTO WILSON STREET, TURN WITH VICTORIA STREET, THEN TH PASSENGERS USING THE SAME ROUTE.
12.2				OSPITAL, PASS NGIDI PICK UP AND DROP OFF PASS CWAKA THEN ENI AND RETURN WITH THE PASSENGERS USING THE SAME
12.3	FROM APPROVE	052777 - TUGELA FERRY TO PIETERMARITZBURG D TAXI RANK IN TUGELA FERRY INTO R33 PASS GR URG TAXI RANK, RETURN ALONG FORWARD ROUTI		NEW HANOVER INTO OLD GREYTOWN ROAD INTO
12.4	FROM APPROVE			STLE PASS VOLKSRUST, STANDERTON PASS BALFOUR INTO ND RETURN ALONG THE FORWARD ROUTE IN RESERVE.
12.5		0052780 - TUGELA FERRY TO GREYTOWN D TAXI RANK IN TUGELA FERRY INTO R33 ROADS, F	PASS KEATES DI	RIFT - INTO GREYTOWN TAXI RANK RETURN ALONG THE SAME
12.6	2202DH2202DH0 FROM APPROVE	0052781 - TUGELA FERRY TO POMEROY D TAXI RANK IN TUGELA FERRY INTO R33 AND PRO	CEED TO POME	ROY TAXI RANK, RETURN ALONG THE SAME ROUTE.
12.7	FROM APPROVE			NEW HANOVER INTO OLD GREYTOWN ROAD INTO N3 DROP OFF ND LOAD PASSENGERS, RETURN ALONG THE FORWARD ROUTE

		transport		GAZETTE
Q		Department:		LGKZNG49-2023-MAR
4		Transport <b>Province of KwaZulu-Natal</b>		REGION: ALL
1)	Application Nur	nber: APP0151679	2)	Gazette Number: LGKZNG49-2023-MAR
3)	Applicant: DP C ID NO. 73092553 Association: TH		4)	Applicant Address: P.O BOX 409 HARDING
5)	Existing Licence ID NO. NOT APP	e Holder: NOT APPLICABLE PLICABLE	6)	4680 Existing Licence Holder Address: NOT APPLICABLE
7)	Type of applicat	tion: NEW OPERATING LICENCE	8)	Operating Licence Number: NOTAVAILABLE
9)	Vehicle Type: M		10)	1 X 15 (SEATED) + 0 (STANDING)
11)	Region: UGU-O	GWINI		
12.1	2100HE32019O1	0150038 - HARDING TO MATATIELE		
	LIVINGSTONE S AT N2 TURN TO	TREET UNTIL YOU APPROACH LIVINGSTONE HAWKINS S	STREET INTE	ET, UPON REACHING THE INTERSECTION TURN LEFT INTO ERSECTION, TURN RIGHT INTO HAWKINS STREET LEADING TO N2, FF – LOAD ) PROCEED UNTIL YOU REACH MATATIELE TAXI RANK
12.2	2100HE61002P1	0150056 - HARDING TO CARLETONVILLE (NW)		
	LIVINGSTONE S AT N2 JOIN R56	ED TAXI RANK IN HARDING EXIT AND TURN LEFT TO FIEL TREET UNTIL YOU APPROACH LIVINGSTONE /HAWKINS 3 PASS UMZIMKULU, IXOPO, MOOI RIVER, HARRISMITH, W OP & PASS) JOIN M2 TO CARLETON TAXI RANK AND ON R	STREET INT	ERSECTION, TURN RIGHT INTO HAWKINS STREET LEADING TO N2 LERS, VEREENINING (DROP & PASS), JOIN M2 TO CARTONVILLE
12.3	22026D11008Z10	0052026 - HARDING TO JOHANNESBURG		
	AND JOIN ALEX	ANDRA ROAD INTO COMMERCIAL STREET IN PIETERMAF ELBERG, BOKSBURG, SPRUIT, ALBERTON AND JOINING N	RITZBURG, J M2 TO RISSI	O N2, JOIN R56, PASS UMZIMKHULU, RICHMOND, THORNVILLE, IOIN N3 AND PASS HOWICK, MOOI RIVER, HARRISMITH, WARDEN, K STREET AND TURN RIGHT INTO DE VILLIERS IN JOHANNESBURG IRG. OFFLOAD, LOAD AND RETURN ALONG THE FORWARD ROUTE
12.4	22026D21004R1	0052004 - HARDING TAXI RANK TO DURBAN.		
	UNTIL APPROAC AND TURN TO T ROAD, TURN RIG (OFFLOAD & LO YOU JOIN SMITH	CHING LIVINGSTONE / HAWKINS STREET INTERSECTION, HE RIGHT (EAST) PROCEED AND TURN LEFT INTO JOYNI GHT TO OLD MAIN ROAD (TE HUIS), TURN RIGHT TO MOE AD), (SWINTON ROAD), PROCEED TO N2 UNTIL YOU JOIN	, TURN RIGH ER ROAD, T BENI ROAD J N SMITH STR	G THE INTERSECTION, TURN LEFT INTO LIVINGSTONE STREET TT INTO HAWKINS STREET LEADING TO N2. PROCEED ALONG N2 URN LEFT INTO PROSPECTON ROAD, TURN RIGHT TO WILCOX IOIN HIMALAYAS ROAD (PENDLEBURY ROAD), TO RANK 59A REET, WARWICK AVENUE, OLD DUTCH ROAD, CENTENARY UNTIL IL YOU REACH RANK B. OFFLOAD, LOAD AND RETURN ALONG THE
12.5	22026D22024E1	0052009 - HARDING TAXI RANK TO KOKSTAD.		
	STREET UNTIL Y	YOU APPROACH THE LIVINGSTONE / HAWKINS STREET I	NTERSECTI	EACHING THE INTERSECTION, TURN LEFT INTO LIVINGSTONE ON TURN RIGHT INTO HAWKINS STREET LEADING TO N2. IVED TAXI RANK IN KOKSTAD TAXI RANK OFFLOAD, LOAD AND
12.6	22026D22026D0	0052007 - HARDING TAXI RANK TO IZINGOLWENI.		
	STREET UNTIL Y	YOU APPROACH THE LIVINGSTONE / HAWKINS STREET II	NTERSECTION YOU TURN 1	EACHING THE INTERSECTION YOU TURN LEFT INTO LIVINGSTONE DN; TURN RIGHT INTO HAWKINS STREET LEADING TO N2. TO THE RIGHT INTO APPROVED TAXI RANK IN IZINGOLWENI.
12.7	22026D22026D0	0052010 - HARDING TAXI RANK TO EGUGWINI.		
	STREET UNTIL / PROCEED ALON	APPROACHING THE LIVINGSTONE / HAWKINS STREET IN	TERSECTIO URN TO THE	E LEFT TO UMZIMKULU ROAD AND PROCEED INTO APPROVED
12.8	22026D22026D0	0052011 - HARDING TO KWA-JALI		
	STREET UNTIL / PROCEED ALON	APPROACHING THE LIVINGSTONE / HAWKINS STREET IN	TERSECTIO G TO THE LI	CHING THE INTERSECTION, TURN LEFT INTO LIVINGSTONE N; AND TURN RIGHT INTO HAWKINS STREET LEADING TO N2. EFT (WEZA ROAD), PROCEED AGAIN INTO APPROVED TAXI RANK N REVERSE.
12.9	FROM APPROVE STREET UNTIL A ALONG N2 AND	APPROACHING THE LIVINGSTONE / HAWKINS STREET IN	TERSECTIO	CHING THE INTERSECTION, YOU TURN LEFT INTO LIVINGSTONE N; TURN RIGHT INTO HAWKINS STREET LEADING TO N2. PROCEED NEZI (WEZA ROAD). OFFLOAD, LOAD AND RETURN ALONG THE
12.10	22026D22026D0	0052013 - HARDING TAXI RANK TO WEZA SAWMILL.		
	STREET UNTIL PROCEED ALON ROUTE IN REVE	YOU APPROACH THE LIVINGSTONE / HAWKINS STREET II IG N2 AND TURN LEFT (WEZA ROAD) INTO APPROVED TA IRSE.	NTERSECT	CHING THE INTERSECTION, TURN LEFT INTO LIVINGSTONE ON; TURN RIGHT INTO HAWKINS STREET LEADING TO N2. SAWMILL. OFFLOAD, LOAD AND RETURN ALONG THE FORWARD
12.11	22026D22026D0	0052014 - HARDING TAXI RANK TO KWA MBOTHO.		
	STREET UNTIL /	APPROACHING THE LIVINGSTONE / HAWKINS STREET IN TURN RIGHT (EAST), PROCEED INTO APPROVED TAXI RA	TERSECTIO	CHING THE INTERSECTION TURN LEFT INTO LIVINGSTONE N, TURN RIGHT INTO HAWKINS STREET LEADING TO N2. PROCEED MBOTHO. OFFLOAD, LOAD AND RETURN ALONG THE FORWARD

1		two man a set	
M		transport	GAZETTE
Sh		Department: Transport	LGKZNG49-2023-MAR
	AND AND A SUM	Province of KwaZulu-Nata	REGION: ALL
12.12	22026D22026D00	0052015 - HARDING TO SANTOMBE	
	STREET UNTIL A	APPROACHING LIVINGSTONE / HAWKIN TURN RIGHT (EAST), PROCEED INTO A	TO FIELD STREET UPON REACHING THE INTERSECTION, TURN LEFT INTO LIVINGSTONE NS STREET INTERSECTION, TURN RIGHT INTO HAWKINS STREET LEADING TO N2. PROCEED APPROVED TAXI RANK IN SANTOMBE. OFFLOAD, LOAD AND RETURN ALONG THE FORWARD
12.13		0052016 - HARDING TAXI RANK TO NYU	JSWA.
	STREET UNTIL Y	OU APPROACH THE LIVINGSTONE / H IG N2 AND TURN RIGHT (EAST), PROC	TO FIELD STREET UPON REACHING THE INTERSECTION, YOU TURN LEFT INTO LIVINGSTONE AWKINS STREET INTERSECTION; TURN RIGHT INTO HAWKINS STREET LEADING TO N2. EED INTO APPROVED TAXI RANK IN NYUSWA. OFFLOAD, LOAD AND RETURN ALONG THE
12.14	22026D22026D00	0052017 - HARDING TO RIETVLEI	
	STREET UNTIL A ALONG N2 AND	<b>APPROACHING THE LIVINGSTONE/HAV</b>	TO FIELD STREET UPON REACHING THE INTERSECTION, TURN LEFT INTO LIVINGSTONE VKINS STREET INTERSECTION; TURN RIGHT INTO HAWKINS STREET LEADING TO N2. PROCEED 'OU JOIN R56 (MANUBER) AND TURN RIGHT AND PROCEED INTO APPROVED TAXI RANK IN FORWARD ROUTE IN REVERSE.
12.15	22026D22026D00	0052018 - HARDING TO NGUNJINI	
	STREET UNTIL Y PROCEED ALON	OU APPROACH THE LIVINGSTONE / H	TO FIELD STREET UPON REACHING THE INTERSECTION, YOU TURN LEFT INTO LIVINGSTONE AWKINS STREET INTERSECTION; TURN RIGHT INTO HAWKINS STREET LEADING TO N2. UNTIL YOU TURN TO THE RIGHT AT SINGISI ROAD AND PROCEED INTO APPROVED TAXI RANK HE FORWARD ROUTE IN REVERSE.
12.16	22026D22026D00	0052019 - HARDING TO KWA-GQIGQA	
	UNTIL APPROAC STREET TURN I	HING THE LIVINGSTONE / HAWKINS S EFT AND PROCEED ALONG BIZANA R	TO FIELD STREET UPON REACHING THE INTERSECTION, LEFT INTO LIVINGSTONE STREET TREET INTERSECTION, TURN RIGHT INTO HAWKINS STREET LEADING TO N2. AT HAWKINS OAD UNTIL YOU TURN TO THE LEFT TO KWA-GQIGQA ROAD P327 AND PROCEED INTO I ALONG THE FORWARD ROUTE IN REVERSE.
12.17	22026D22026D00	0052020 - HARDING TO KWAMACHI	
	LEFT INTO LIVIN ROAD UNTIL YO	GSTONE STREET UNTIL YOU APPROA	IELD STREET UPON REACHING THE LIVINGSTONE / FIELD STREET INTERSECTION, YOU TURN CH THE LIVINGSTONE / HAWKINS STREET YOU TURN TO THE LEFT AND PROCEED WITH BIZANA ROAD P58 AND PROCEED INTO APPROVED TAXI RANK. OFFLOAD, LOAD AND RETURN ALONG
12.18	22026D22026D00	0052021 - HARDING TO UMZIMKHULU.	
	FROM APPROVE OFFLOAD, LOAD	ED TAXI RANK IN HARDING PROCEED / AND RETURN ALONG THE FORWARD	ALONG HAWKINS STREET INTO N2, JOIN R56 TO APPROVED TAXI RANK UMZIMKHULU. ROUTE IN REVERSE.
12.19	22026D22026D00	0052022 - HARDING TO BIZANA.	
	INTO R56 TO AP ROUTE IN REVE	PROVED TAXI RANK IN BIZANA IN THE RSE.	ONG HAWKINS STREET INTO N2, PROCEED UNTIL YOU JOIN GUNDRIFT/BIZANA, AND TURN LEFT EASTERN CAPE. OFFLOAD, LOAD AND RETURN ALONG THE FORWARD ROUTE FORWARD
12.20	THEN TURN LEF		K IN HARDING PROCEED ALONG HAWKINS STREET INTO N2, PROCEED TOWARDS KOKSTAD LEFT INTO R61 (PHAKADE) PROCEED INTO APPROVED TAXI RANK IN FLAGSTAFF. ROUTE IN REVERSE.
	ALTERNATIVELY HARDING.	(: TURN AT MAGUSHENI (R61) TOWARI	DS BIZANA, TURN LEFT AND JOIN HARDING ROAD AT THE NOMLACU TURN OFF PROCEED TO
12.21	AND TURN LEFT FLAGSTAFF (DR	TOWARDS UMTATA AND TURN LEFT OP OFF), PROCEED ALONG R61 TO LU	K IN HARDING PROCEED ALONG HAWKINS STREET INTO N2, PROCEED AND PASS KOKSTAD INTO R61 (PHAKADE) PROCEDD AND TURN RIGHT AT MAGUSHENI AND PROCEED TO JSIKISIKI TAXI RANK. OFFLOAD, LOAD AND RETURN ALONG THE FORWARD ROUTE IN REVERSE. JS BIZANA, TURN LEFT AND JOIN HARDING ROAD AT THE NOMLACU TURN OFF AND PROCEED
12.22		0052029 - FROM THUTHUKANI (HARDIN ENGERS EN ROUTE.	IG) TAXI RANK TO POINTS WITHIN THE PROVINCE OF KZN ONLY. NO PICKING UP OR SETTING
12.23		0052006 - HARDING TO PORT SHEPSTO	DNE
	UNTIL APPROAC	CHING THE LIVINGSTONE / HAWKINS S N TO THE RIGHT (EAST) AND PROCEE	FIELD STREET UPON REACHING THE INTERSECTION, TURN LEFT INTO LIVINGSTONE STREET TREET INTERSECTION, AND TURN RIGHT INTO HAWKINS STREET LEADING TO N2. PROCEED D TO APPROVED TAXI RANK IN PORT SHEPSTONE. OFFLOAD, LOAD AND RETURN ALONG THE
12.24	22026D22068T10	0052008 - HARDING TAXI RANK TO PIET	TERMARITZBURG.
	APPROACHING LEFT (WEST) PF PIETERMARITZE	THE LIVINGSTONE / HAWKINS STREET COCEED UNTIL TURNING RIGHT TO R5 BURG EITHER TURN LEFT INTO COLLE	REET, UPON REACHING THE INTERSECTION, TURN LEFT INTO LIVINGSTONE STREET UNTIL INTERSECTION AND TURN RIGHT INTO HAWKINS STREET LEADING TO N2. AT N2, TURN TO THE 6. PROCEED ALONG RS6 AND PASS UMZIMKULU, IXOPO, RICHMOND, AND AT GE ROAD OR TURN LEFT INTO COMMERCIAL ROAD UNTIL JOINING LONGMARKET STREET INTO DAD, LOAD AND RETURN ALONG THE FORWARD ROUTE IN REVERSE.
		F AT MZIMKHULU, IXOPO AND RICHMC	ND.
12.25		0052027 - HARDING TO WELKOM	
	AND JOIN ALEX/	ANDRA ROAD INTO COMMERCIAL STR ILEHEM, SENEKAL, WINBURG, JOIN R7	ALONG HAWKINS STREET INTO N2, JOIN R56, PASS UMZIMKHULU, RICHMOND, THORNVILLE, EET IN PIETERMARITZBURG, JOIN N3 AND PASS HOWICK, MOOI RIVER, HARRISMITH, JOIN N5 3 TO VIRGINIA INTO WELKOM TAXI RANK. OFFLOAD, LOAD AND RETURN ALONG THE FORWARD

		transport		C A ZETTE		
25		transport Department:		GAZETTE		
2		Transport		LGKZNG49-2023-MAR		
	AND AND A CANADA	Province of KwaZulu-Natal		REGION: ALL		
1)	Application Nur	nber: APP0151688	2)	Gazette Number: LGKZNG49-2023-MAR		
3)	Applicant: DP C		4)	Applicant Address: P.O BOX 409		
		IUTHUKANI TAXI ASSOCIATION (HARDING)		HARDING 4680		
5)	Existing Licenc ID NO. NOT APP	e Holder: NOT APPLICABLE PLICABLE	6)	Existing Licence Holder Address: NOT APPLICABLE		
7)	Type of applica	tion: NEW OPERATING LICENCE	8)	Operating Licence Number: NOTAVAILABLE		
9)	Vehicle Type: N	IINIBUS	10)	1 X 15 (SEATED) + 0 (STANDING)		
11)	Region: UGU-O	GWINI				
12.1	2100HE32019O1	0150038 - HARDING TO MATATIELE				
	LIVINGSTONE S AT N2 TURN TO	TREET UNTIL YOU APPROACH LIVINGSTONE HAWKIN	S STREET INT	ET, UPON REACHING THE INTERSECTION TURN LEFT INTO ERSECTION, TURN RIGHT INTO HAWKINS STREET LEADING TO N2, FF – LOAD ) PROCEED UNTIL YOU REACH MATATIELE TAXI RANK		
12.2	2100HE61002P1	0150056 - HARDING TO CARLETONVILLE (NW)				
	LIVINGSTONE S AT N2 JOIN R56	TREET UNTIL YOU APPROACH LIVINGSTONE /HAWKIN	IS STREET INT I, WARDEN VIL	UPON REACHING THE INTERSECTION TURN LEFT INTO TERSECTION, TURN RIGHT INTO HAWKINS STREET LEADING TO N2 LERS, VEREENINING (DROP & PASS), JOIN M2 TO CARTONVILLE E THE SAME ROUTE.		
12.3	2100HE6100G71	0150059 - HARDING TO ORKNEY				
	FROM APPROVED TAXI RANK IN HARDING EXIT AND TURN LEFT TO FIELD STREET, UPON REACHING THE INTERSECTION TURN LEFT INTO LIVINGSTONE STREET UNTIL YOU APPROACH LIVINGSTONE / HAWKINS STREET INTERSECTION, TURN RIGHT INTO HAWKINS STREET LEADING TO N2, AT N2 JOIN R56 PASS UMZIMKULU, IXOPO, RICHMOND, PIETERMARITZBURG (DROP AND PASS), JOIN THE N3 PASS HOWICK, MOOI RIVER, HARRISMITH, TURN TOWARDS BETLEHEM, PASS BETLEHEM, LANDRY& KROONSTAD AND STRAIGHT TO THE TAXI RANK IN ORKNEY AND USE THE SAME ROUTE ON RETURN.					
12.4	2100HE6100IN1	0150055 - HARDING TO RUSTENBURG				
	FROM APPROVED TAXI RANK IN HARDING EXIT AND TURN LEFT TO FIELD STREET, UPON REACHING THE INTERSECTION TURN LEFT INTO LIVINGSTONE STREET UNTIL YOU APPROACH LIVINGSTONE / HAWKINS STREET INTERSECTION, TURN RIGHT INTO HAWKINS STREET LEADING N2 AT N2 JOIN R56, PASS UMZIMKULU, IXOPO, RICHMOND, PIETERMARITZBURG (DROP AND PASS), JOIN N3 TO JOHANNESBURG PROCEED UNTIL YOU JOIN N1 NORTH GOING PASS BOKSBURG, JOIN N1 TO PRETORIA TURN INTO R562, PROCEED UNTIL JOINING R511 PROCEED TO N4 TO RUSTENBURG TAXI RANK AND USE THE SAME ROUTE ON RETURN.					
12.5	22026D11008Z10052026 - HARDING TO JOHANNESBURG					
	21. FROM APPROVED TAXI RANK HARDING PROCEED ALONG HAWKINS STREET INTO N2, JOIN R56, PASS UMZIMKHULU, RICHMOND, THORNVILLE, AND JOIN ALEXANDRA ROAD INTO COMMERCIAL STREET IN PIETERMARITZBURG, JOIN N3 AND PASS HOWICK, MOOI RIVER, HARRISMITH, WARDEN, VILLIERS, HEIDELBERG, BOKSBURG, SPRUIT, ALBERTON AND JOINING M2 TO RISSIK STREET AND TURN RIGHT INTO DE VILLIERS IN JOHANNESBURG PARK CITY TAXI RANK AND PROCEED INTO APPROVED TAXI RANK IN JOHANNESBURG. OFFLOAD, LOAD AND RETURN ALONG THE FORWARD ROUTE IN REVERSE.					
12.6	22026D21004R1	0052004 - HARDING TAXI RANK TO DURBAN.				
	APPROVED TAXI RANK IN HARDING, TURN LEFT TO FIELD STREET UPON REACHING THE INTERSECTION, TURN LEFT INTO LIVINGSTONE STREET UNTIL APPROACHING LIVINGSTONE / HAWKINS STREET INTERSECTION, TURN RIGHT INTO HAWKINS STREET LEADING TO N2, PROCEED ALONG N2 AND TURN TO THE RIGHT (EAST) PROCEED AND TURN LEFT INTO JOYNER ROAD, TURN LEFT INTO PROSPECTON ROAD, TURN RIGHT TO WILCOX ROAD, TURN RIGHT TO OLD MAIN ROAD (TE HUIS), TURN RIGHT TO MOBENI ROAD JOIN HIMALAYAS ROAD (PENDLEBURY ROAD), TO RANK 59A (OFFLOAD & LOAD), (SWINTON ROAD), PROCEED TO N2 UNTIL YOU JOIN SMITH STREET, WARWICK AVENUE, OLD DUTCH ROAD, CENTENARY UNTIL YOU JOIN SMITH STREET, WARWICK AVENUE, OLD DUTCH ROAD, CENTENARY UNTIL YOU REACH RANK B. OFFLOAD, LOAD AND RETURN ALONG THE FORWARD ROUTE IN REVERSE.					
12.7	22026D22024E1	0052009 - HARDING TAXI RANK TO KOKSTAD.				
	FROM APPROVED TAXI RANK IN HARDING TURN LEFT INTO FIELD STREET UPON REACHING THE INTERSECTION, TURN LEFT INTO LIVINGSTONE STREET UNTIL YOU APPROACH THE LIVINGSTONE / HAWKINS STREET INTERSECTION TURN RIGHT INTO HAWKINS STREET LEADING TO N2. PROCEED ALONG N2 AND TURN LEFT (WEST) JOIN R56 AND PROCEED INTO APPROVED TAXI RANK IN KOKSTAD TAXI RANK OFFLOAD, LOAD AND RETURN ALONG THE FORWARD ROUTE IN REVERSE.					
12.8	22026D22026D0	0052007 - HARDING TAXI RANK TO IZINGOLWENI.				
	STREET UNTIL	FROM APPROVED TAXI RANK IN HARDING, TURN LEFT INTO FIELD STREET UPON REACHING THE INTERSECTION YOU TURN LEFT INTO LIVINGSTONE STREET UNTIL YOU APPROACH THE LIVINGSTONE / HAWKINS STREET INTERSECTION; TURN RIGHT INTO HAWKINS STREET LEADING TO N2. PROCEED ALONG N2AND TURN TO THE RIGHT (EAST) PROCEED UNTIL YOU TURN TO THE RIGHT INTO APPROVED TAXI RANK IN IZINGOLWENI. OFFLOAD, LOAD AND RETURN ALONG THE FORWARD ROUTE IN REVERSE.				
12.9	22026D22026D00052010 - HARDING TAXI RANK TO EGUGWINI.					
	FROM APPROVED TAXI RANK IN HARDING TURN LEFT TO FIELD STREET UPON REACHING THE INTERSECTION, TURN LEFT INTO LIVINGSTONE STREET UNTIL APPROACHING THE LIVINGSTONE / HAWKINS STREET INTERSECTION; TURN RIGHT INTO HAWKINS STREET LEADING TO N2. PROCEED ALONG N2 AND TURN TO THE RIGHT, PROCEED UNTIL YOU TURN TO THE LEFT TO UMZIMKULU ROAD AND PROCEED INTO APPROVED TAXI RANK IN GUGWINI. OFFLOAD, LOAD AND RETURN ALONG THE FORWARD ROUTE IN REVERSE.					
12.10	0 22026D22026D00052011 - HARDING TO KWA-JALI					
	STREET UNTIL	APPROACHING THE LIVINGSTONE / HAWKINS STREET	INTERSECTION	ACHING THE INTERSECTION, TURN LEFT INTO LIVINGSTONE DN; AND TURN RIGHT INTO HAWKINS STREET LEADING TO N2. EFT (WEZA ROAD), PROCEED AGAIN INTO APPROVED TAXI RANK N REVERSE.		

				0 A 7 F 7	
M		transport		GAZET	IE
Sh		Department: Transport		LGKZNG49-20	23-MAR
	Annual South	Province of KwaZulu-Nata	al	REGION: ALL	
12.11	FROM APPROVE STREET UNTIL A ALONG N2 AND	APPROACHING THE LIVINGSTONE / H	T TO FIELD STREET UPON REACHING AWKINS STREET INTERSECTION; TUR APPROVED TAXI RANK IN IKHWEZI (V	IN RIGHT INTO HAWKINS STREET L	EADING TO N2. PROCEED
12.12	22026D22026D0	0052013 - HARDING TAXI RANK TO WI	EZA SAWMILL.		
	STREET UNTIL '	YOU APPROACH THE LIVINGSTONE / NG N2 AND TURN LEFT (WEZA ROAD)	T TO FIELD STREET UPON REACHING HAWKINS STREET INTERSECTION; TU INTO APPROVED TAXI RANK IN SAWN	RN RIGHT INTO HAWKINS STREET	LEADING TO N2.
12.13	22026D22026D0	0052014 - HARDING TAXI RANK TO KV	VA MBOTHO.		
	STREET UNTIL /	APPROACHING THE LIVINGSTONE / H TURN RIGHT (EAST), PROCEED INTO	T TO FIELD STREET UPON REACHING AWKINS STREET INTERSECTION, TUR APPROVED TAXI RANK IN KWAMBOTH	IN RIGHT INTO HAWKINS STREET L	EADING TO N2. PROCEED
12.14	22026D22026D0	0052015 - HARDING TO SANTOMBE			
	STREET UNTIL /	APPROACHING LIVINGSTONE / HAWK TURN RIGHT (EAST), PROCEED INTO	T TO FIELD STREET UPON REACHING INS STREET INTERSECTION, TURN RIG APPROVED TAXI RANK IN SANTOMBE	GHT INTO HAWKINS STREET LEAD	ING TO N2. PROCEED
12.15	22026D22026D0	0052016 - HARDING TAXI RANK TO NY	′USWA.		
	STREET UNTIL	YOU APPROACH THE LIVINGSTONE /	T TO FIELD STREET UPON REACHING HAWKINS STREET INTERSECTION; TU CEED INTO APPROVED TAXI RANK IN I	RN RIGHT INTO HAWKINS STREET	LEADING TO N2.
12.16	22026D22026D0	0052017 - HARDING TO RIETVLEI			
	STREET UNTIL / ALONG N2 AND	APPROACHING THE LIVINGSTONE/HA	T TO FIELD STREET UPON REACHING WKINS STREET INTERSECTION; TURN YOU JOIN R56 (MANUBER) AND TURN FORWARD ROUTE IN REVERSE.	RIGHT INTO HAWKINS STREET LE	ADING TO N2. PROCEED
12.17	22026D22026D0	0052018 - HARDING TO NGUNJINI			
	STREET UNTIL Y	YOU APPROACH THE LIVINGSTONE /	T TO FIELD STREET UPON REACHING HAWKINS STREET INTERSECTION; TU D UNTIL YOU TURN TO THE RIGHT AT THE FORWARD ROUTE IN REVERSE.	RN RIGHT INTO HAWKINS STREET	LEADING TO N2.
12.18	22026D22026D0	0052019 - HARDING TO KWA-GQIGQA			
	FROM APPROVED TAXI RANK IN HARDING TURN LEFT TO FIELD STREET UPON REACHING THE INTERSECTION, LEFT INTO LIVINGSTONE STREET UNTIL APPROACHING THE LIVINGSTONE / HAWKINS STREET INTERSECTION, TURN RIGHT INTO HAWKINS STREET LEADING TO N2. AT HAWKINS STREET TURN LEFT AND PROCEED ALONG BIZANA ROAD UNTIL YOU TURN TO THE LEFT TO KWA-GQIGQA ROAD P327 AND PROCEED INTO APPROVED TAXI RANK. OFFLOAD, LOAD AND RETURN ALONG THE FORWARD ROUTE IN REVERSE.				
12.19	22026D22026D0	0052020 - HARDING TO KWAMACHI			
	LEFT INTO LIVIN ROAD UNTIL YO THE FORWARD	IGSTONE STREET UNTIL YOU APPRO DU TURN TO THE LEFT TO KWAMACHI ROUTE IN REVERSE.	FIELD STREET UPON REACHING THE I ACH THE LIVINGSTONE / HAWKINS ST ROAD P58 AND PROCEED INTO APPR	REET YOU TURN TO THE LEFT AN	D PROCEED WITH BIZANA
12.20	22026D22026D0	0052021 - HARDING TO UMZIMKHULU			
		ED TAXI RANK IN HARDING PROCEED AND RETURN ALONG THE FORWAR	ALONG HAWKINS STREET INTO N2, J D ROUTE IN REVERSE.	OIN R56 TO APPROVED TAXI RANK	UMZIMKHULU.
12.21		0052022 - HARDING TO BIZANA.	-		
		PROVED TAXI RANK IN BIZANA IN TH	ONG HAWKINS STREET INTO N2, PRO E EASTERN CAPE. OFFLOAD, LOAD AI		
12.22	THEN TURN LEF		IK IN HARDING PROCEED ALONG HAV I LEFT INTO R61 (PHAKADE) PROCEED D ROUTE IN REVERSE.		
	ALTERNATIVEL' HARDING.	Y: TURN AT MAGUSHENI (R61) TOWA	RDS BIZANA, TURN LEFT AND JOIN HA	RDING ROAD AT THE NOMLACU TU	JRN OFF PROCEED TO
12.23	AND TURN LEFT FLAGSTAFF (DF	TOWARDS UMTATA AND TURN LEFT ROP OFF), PROCEED ALONG R61 TO L	IK IN HARDING PROCEED ALONG HAV INTO R61 (PHAKADE) PROCEDD AND USIKISIKI TAXI RANK. OFFLOAD, LOAI IDS BIZANA, TURN LEFT AND JOIN HAF	TURN RIGHT AT MAGUSHENI AND O AND RETURN ALONG THE FORW	PROCEED TO ARD ROUTE IN REVERSE.
12.24	22026D22067A1	0052006 - HARDING TO PORT SHEPS1	ONE		
	UNTIL APPROAC ALONG N2, TUR	CHING THE LIVINGSTONE / HAWKINS	FIELD STREET UPON REACHING THE STREET INTERSECTION, AND TURN R ED TO APPROVED TAXI RANK IN PORT	IGHT INTO HAWKINS STREET LEAD	DING TO N2. PROCEED

		<b>transport</b> Department: Transport Province of KwaZulu-Natal	GAZETTE LGKZNG49-2023-MAR REGION: ALL	
12.25	FROM HARDING TAXI RANK, TURN LEFT TO FIELD STREET, UPON REACHING THE INTERSECTION, TURN LEFT INTO LIVINGSTONE STREET UNTIL			
	APPROACHING THE LIVINGSTONE / HAWKINS STREET INTERSECTION AND TURN RIGHT INTO HAWKINS STREET LEADING TO N2. AT N2, TURN TO ' LEFT (WEST) PROCEED UNTIL TURNING RIGHT TO R56. PROCEED ALONG R56 AND PASS UMZIMKULU, IXOPO, RICHMOND, AND AT PIETERMARITZBURG EITHER TURN LEFT INTO COLLEGE ROAD OR TURN LEFT INTO COMMERCIAL ROAD UNTIL JOINING LONGMARKET STREET IN APPROVED TAXI RANK IN PIETERMARITZBURG. OFFLOAD, LOAD AND RETURN ALONG THE FORWARD ROUTE IN REVERSE.			
	ONLY DROP OFF	F AT MZIMKHULU, IXOPO AND RICHMOND.		
12.26	22026D7204W61	0052027 - HARDING TO WELKOM		
	AND JOIN ALEXA	ED TAXI RANK IN HARDING PROCEED ALONG HAWKINS STREET INTO N2, JOIN ANDRA ROAD INTO COMMERCIAL STREET IN PIETERMARITZBURG, JOIN N3 AN ILEHEM, SENEKAL, WINBURG, JOIN R73 TO VIRGINIA INTO WELKOM TAXI RANK RSE.	D PASS HOWICK, MOOI RIVER, HARRISMITH, JOIN N5	

		transport			GAZETTE	
		Department:			LGKZNG49-2023-MAR	
		Transport				
	ALL STREET	Province of KwaZulu-Nata	I		REGION: ALL	
1)	Application Nun	nber: APP0151689	2)	Gazet	e Number: LGKZNG49-2023-MAR	
	Applicant: DP C		4)		ant Address:	
	ID NO. 73092553 Association: TH	366088 IUTHUKANI TAXI ASSOCIATION (H		P.O B HARD	DX 409	
				4680		
	Existing Licence ID NO. NOT APP	e Holder: NOT APPLICABLE PLICABLE	6)		ng Licence Holder Address: PPLICABLE	
7)	Type of applicat	ion: NEW OPERATING LICENCE	8)	Opera	ting Licence Number: NOTAVAILABLE	
9)	Vehicle Type: M	INIBUS	10)	1 X 15	(SEATED) + 0 (STANDING)	
11)	Region: UGU-OG	GWINI				
12.1	2100HE32019O1	0150038 - HARDING TO MATATIELE				
	LIVINGSTONE S AT N2 TURN TO	TREET UNTIL YOU APPROACH LIVING	STONE HAWKINS STREET IN	ERSECTI	I REACHING THE INTERSECTION TURN LEFT INTO DN, TURN RIGHT INTO HAWKINS STREET LEADING TO N2, D ) PROCEED UNTIL YOU REACH MATATIELE TAXI RANK	
12.2	2100HE61002P10	0150056 - HARDING TO CARLETONVIL	LE (NW)			
	LIVINGSTONE S AT N2 JOIN R56,	TREET UNTIL YOU APPROACH LIVING	STONE /HAWKINS STREET IN ER, HARRISMITH, WARDEN VI	TERSECT LLERS, VE	ACHING THE INTERSECTION TURN LEFT INTO ON, TURN RIGHT INTO HAWKINS STREET LEADING TO N2 REENINING (DROP & PASS), JOIN M2 TO CARTONVILLE ME ROUTE.	
12.3	2100HE6100G71	0150059 - HARDING TO ORKNEY				
	FROM APPROVED TAXI RANK IN HARDING EXIT AND TURN LEFT TO FIELD STREET, UPON REACHING THE INTERSECTION TURN LEFT INTO LIVINGSTONE STREET UNTIL YOU APPROACH LIVINGSTONE / HAWKINS STREET INTERSECTION, TURN RIGHT INTO HAWKINS STREET LEADING TO N2, AT N2 JOIN R56 PASS UMZIMKULU, IXOPO, RICHMOND, PIETERMARITZBURG (DROP AND PASS), JOIN THE N3 PASS HOWICK, MOOI RIVER, HARRISMITH, TURN TOWARDS BETLEHEM, PASS BETLEHEM, LANDRY& KROONSTAD AND STRAIGHT TO THE TAXI RANK IN ORKNEY AND USE THE SAME ROUTE ON RETURN.					
12.4	2100HE6100IN10150055 - HARDING TO RUSTENBURG					
	FROM APPROVED TAXI RANK IN HARDING EXIT AND TURN LEFT TO FIELD STREET, UPON REACHING THE INTERSECTION TURN LEFT INTO LIVINGSTONE STREET UNTIL YOU APPROACH LIVINGSTONE / HAWKINS STREET INTERSECTION, TURN RIGHT INTO HAWKINS STREET LEADING N2 AT N2 JOIN R56, PASS UMZIMKULU, IXOPO, RICHMOND, PIETERMARITZBURG (DROP AND PASS), JOIN N3 TO JOHANNESBURG PROCEED UNTIL YOU JOIN N1 NORTH GOING PASS BOKSBURG, JOIN N1 TO PRETORIA TURN INTO R562, PROCEED UNTIL JOINING R511 PROCEED TO N4 TO RUSTENBURG TAXI RANK AND USE THE SAME ROUTE ON RETURN.					
12.5	22026D11008Z10052026 - HARDING TO JOHANNESBURG					
	21. FROM APPROVED TAXI RANK HARDING PROCEED ALONG HAWKINS STREET INTO N2, JOIN R56, PASS UMZIMKHULU, RICHMOND, THORNVILLE, AND JOIN ALEXANDRA ROAD INTO COMMERCIAL STREET IN PIETERMARITZBURG, JOIN N3 AND PASS HOWICK, MOOI RIVER, HARRISMITH, WARDEN, VILLIERS, HEIDELBERG, BOKSBURG, SPRUIT, ALBERTON AND JOINING M2 TO RISSIK STREET AND TURN RIGHT INTO DE VILLIERS IN JOHANNESBURG PARK CITY TAXI RANK AND PROCEED INTO APPROVED TAXI RANK IN JOHANNESBURG. OFFLOAD, LOAD AND RETURN ALONG THE FORWARD ROUTE IN REVERSE.					
12.6	22026D21004R10	0052004 - HARDING TAXI RANK TO DU	RBAN.			
	APPROVED TAXI RANK IN HARDING, TURN LEFT TO FIELD STREET UPON REACHING THE INTERSECTION, TURN LEFT INTO LIVINGSTONE STREET UNTIL APPROACHING LIVINGSTONE / HAWKINS STREET INTERSECTION, TURN RIGHT INTO HAWKINS STREET LEADING TO N2. PROCEED ALONG N2 AND TURN TO THE RIGHT (EAST) PROCEED AND TURN LEFT INTO JOYNER ROAD, TURN LEFT INTO PROSPECTON ROAD, TURN RIGHT TO WILCOX ROAD, TURN NIGHT TO OLD MAIN ROAD (TE HUIS), TURN RIGHT TO MOBENI ROAD JOIN HIMALAYAS ROAD (PENDLEBURY ROAD), TO RANK 59A (OFFLOAD & LOAD), (SWINTON ROAD), PROCEED TO N2 UNTIL YOU JOIN SMITH STREET, WARWICK AVENUE, OLD DUTCH ROAD, CENTENARY UNTIL YOU JOIN SMITH STREET, WARWICK AVENUE, OLD DUTCH ROAD, CENTENARY UNTIL YOU REACH RANK B. OFFLOAD, LOAD AND RETURN ALONG THE FORWARD ROUTE IN REVERSE.					
12.7	22026D22024E10	0052009 - HARDING TAXI RANK TO KO	KSTAD.			
	FROM APPROVED TAXI RANK IN HARDING TURN LEFT INTO FIELD STREET UPON REACHING THE INTERSECTION, TURN LEFT INTO LIVINGSTONE STREET UNTIL YOU APPROACH THE LIVINGSTONE / HAWKINS STREET INTERSECTION TURN RIGHT INTO HAWKINS STREET LEADING TO N2. PROCEED ALONG N2 AND TURN LEFT (WEST) JOIN R56 AND PROCEED INTO APPROVED TAXI RANK IN KOKSTAD TAXI RANK OFFLOAD, LOAD AND RETURN ALONG THE FORWARD ROUTE IN REVERSE.					
12.8	22026D22026D00	0052007 - HARDING TAXI RANK TO IZIN	IGOLWENI.			
	FROM APPROVED TAXI RANK IN HARDING, TURN LEFT INTO FIELD STREET UPON REACHING THE INTERSECTION YOU TURN LEFT INTO LIVINGSTONE STREET UNTIL YOU APPROACH THE LIVINGSTONE / HAWKINS STREET INTERSECTION; TURN RIGHT INTO HAWKINS STREET LEADING TO N2. PROCEED ALONG N2AND TURN TO THE RIGHT (EAST) PROCED UNTIL YOU TURN TO THE RIGHT INTO APPROVED TAXI RANK IN IZINGOLWENI. OFFLOAD, LOAD AND RETURN ALONG THE FORWARD ROUTE IN REVERSE.					
12.9	22026D22026D00	0052010 - HARDING TAXI RANK TO EG	UGWINI.			
	FROM APPROVED TAXI RANK IN HARDING TURN LEFT TO FIELD STREET UPON REACHING THE INTERSECTION, TURN LEFT INTO LIVINGSTONE STREET UNTIL APPROACHING THE LIVINGSTONE / HAWKINS STREET INTERSECTION; TURN RIGHT INTO HAWKINS STREET LEADING TO N2. PROCEED ALONG N2 AND TURN TO THE RIGHT, PROCEED UNTIL YOU TURN TO THE LEFT TO UMZIMKULU ROAD AND PROCEED INTO APPROVED TAXI RANK IN GUGWINI. OFFLOAD, LOAD AND RETURN ALONG THE FORWARD ROUTE IN REVERSE.					
12.10	22026D22026D00	0052011 - HARDING TO KWA-JALI				
	FROM APPROVED TAXI RANK IN HARDING TURN LEFT TO FIELD STREET UPON REACHING THE INTERSECTION, TURN LEFT INTO LIVINGSTONE STREET UNTIL APPROACHING THE LIVINGSTONE / HAWKINS STREET INTERSECTION; AND TURN RIGHT INTO HAWKINS STREET LEADING TO N2. PROCEED ALONG N2 AND TURN LEFT (WEST), PROCEED UNTIL TURNING TO THE LEFT (WEZA ROAD), PROCEED AGAIN INTO APPROVED TAXI RANK IN KWA-JALI (D862). OFFLOAD, LOAD AND RETURN ALONG THE FORWARD ROUTE IN REVERSE.					

		<b>transport</b> Department: Transport Province of KwaZulu-Nata	al	GAZETTE LGKZNG49-2023-MAR REGION: ALL
12.11	FROM APPROVE	PPROACHING THE LIVINGSTONE / H TURN LEFT (WEST) PROCEEDS INTO	T TO FIELD STREET UPON REACHING THE INTER AWKINS STREET INTERSECTION; TURN RIGHT IN ) APPROVED TAXI RANK IN IKHWEZI (WEZA ROAD	TO HAWKINS STREET LEADING TO N2. PROCEED
12.12	FROM APPROVE	OU APPROACH THE LIVINGSTONE / IG N2 AND TURN LEFT (WEZA ROAD)	EZA SAWMILL. T TO FIELD STREET UPON REACHING THE INTER HAWKINS STREET INTERSECTION; TURN RIGHT I INTO APPROVED TAXI RANK IN SAWMILL. OFFLO.	NTO HAWKINS STREET LEADING TO N2.
12.13	FROM APPROVE	VPROACHING THE LIVINGSTONE / H TURN RIGHT (EAST), PROCEED INTO	T TO FIELD STREET UPON REACHING THE INTER	TO HAWKINS STREET LEADING TO N2. PROCEED
12.14	FROM APPROVE	PPROACHING LIVINGSTONE / HAWK TURN RIGHT (EAST), PROCEED INTO	T TO FIELD STREET UPON REACHING THE INTER INS STREET INTERSECTION, TURN RIGHT INTO H APPROVED TAXI RANK IN SANTOMBE. OFFLOAD	AWKINS STREET LEADING TO N2. PROCEED
12.15	FROM APPROVE	OU APPROACH THE LIVINGSTONE / IG N2 AND TURN RIGHT (EAST), PRO	YUSWA. T TO FIELD STREET UPON REACHING THE INTER HAWKINS STREET INTERSECTION; TURN RIGHT I CEED INTO APPROVED TAXI RANK IN NYUSWA. O	NTO HAWKINS STREET LEADING TO N2.
12.16	FROM APPROVE STREET UNTIL A ALONG N2 AND RIETVLEI. OFFLO	VPROACHING THE LIVINGSTONE/HA TURN LEFT (WEZA) PROCEED UNTIL DAD, LOAD AND RETURN ALONG THE	T TO FIELD STREET UPON REACHING THE INTER WKINS STREET INTERSECTION; TURN RIGHT INT YOU JOIN R56 (MANUBER) AND TURN RIGHT AND E FORWARD ROUTE IN REVERSE.	O HAWKINS STREET LEADING TO N2. PROCEED
12.17	FROM APPROVE STREET UNTIL Y PROCEED ALON	OU APPROACH THE LIVINGSTONE / IG N2 AND TURN LEFT AND PROCEEI	T TO FIELD STREET UPON REACHING THE INTER HAWKINS STREET INTERSECTION; TURN RIGHT I D UNTIL YOU TURN TO THE RIGHT AT SINGISI RO, THE FORWARD ROUTE IN REVERSE.	NTO HAWKINS STREET LEADING TO N2.
12.18	FROM APPROVE UNTIL APPROAC STREET TURN I	HING THE LIVINGSTONE / HAWKINS LEFT AND PROCEED ALONG BIZANA	T TO FIELD STREET UPON REACHING THE INTER STREET INTERSECTION, TURN RIGHT INTO HAWI ROAD UNTIL YOU TURN TO THE LEFT TO KWA-GG IN ALONG THE FORWARD ROUTE IN REVERSE.	KINS STREET LEADING TO N2. AT HAWKINS
12.19	FROM APPROVE LEFT INTO LIVIN ROAD UNTIL YO	GSTONE STREET UNTIL YOU APPRO	FIELD STREET UPON REACHING THE LIVINGSTON ACH THE LIVINGSTONE / HAWKINS STREET YOU ROAD P58 AND PROCEED INTO APPROVED TAXI	TURN TO THE LEFT AND PROCEED WITH BIZANA
12.20	FROM APPROVE	2052021 - HARDING TO UMZIMKHULU ED TAXI RANK IN HARDING PROCEED 9 AND RETURN ALONG THE FORWAR	ALONG HAWKINS STREET INTO N2, JOIN R56 TO	APPROVED TAXI RANK UMZIMKHULU.
12.21	FROM APPROVE	PROVED TAXI RANK IN BIZANA IN TH	LONG HAWKINS STREET INTO N2, PROCEED UNT E EASTERN CAPE. OFFLOAD, LOAD AND RETURN	
12.22	22026D22026D00 THEN TURN LEF OFFLOAD, LOAD	0052024 - FROM APPROVED TAXI RAM T INTO N2 TOWARDS UMTATA, TURN AND RETURN ALONG THE FORWAR		ROVED TAXI RANK IN FLAGSTAFF.
	HARDING.		RDS BIZANA, TURN LEFT AND JOIN HARDING ROA	
12.23	AND TURN LEFT FLAGSTAFF (DR	TOWARDS UMTATA AND TURN LEFT OP OFF), PROCEED ALONG R61 TO L	NK IN HARDING PROCEED ALONG HAWKINS STRE F INTO R61 (PHAKADE) PROCEDD AND TURN RIGH USIKISIKI TAXI RANK. OFFLOAD, LOAD AND RETT RDS BIZANA, TURN LEFT AND JOIN HARDING ROAI	IT AT MAGUSHENI AND PROCEED TO JRN ALONG THE FORWARD ROUTE IN REVERSE.
12.24		0052029 - FROM THUTHUKANI (HARDI ENGERS EN ROUTE.	ING) TAXI RANK TO POINTS WITHIN THE PROVINC	E OF KZN ONLY. NO PICKING UP OR SETTING
12.25	UPON LEAVING UNTIL APPROAC	CHING THE LIVINGSTONE / HAWKINS N TO THE RIGHT (EAST) AND PROCE	TONE I FIELD STREET UPON REACHING THE INTERSEC STREET INTERSECTION, AND TURN RIGHT INTO I ED TO APPROVED TAXI RANK IN PORT SHEPSTOI	HAWKINS STREET LEADING TO N2. PROCEED

		<b>transport</b> Department: Transport Province of KwaZulu-Natal	<b>GAZETTE</b> LGKZNG49-2023-MAR REGION: ALL
12.26	6 22026D22068T10052008 - HARDING TAXI RANK TO PIETERMARITZBURG. FROM HARDING TAXI RANK, TURN LEFT TO FIELD STREET, UPON REACHING THE INTERSECTION, TURN LEFT INTO LIVINGSTONE STREET UNTIL APPROACHING THE LIVINGSTONE / HAWKINS STREET INTERSECTION AND TURN RIGHT INTO HAWKINS STREET LEADING TO N2. AT N2, TURN TO THE LEFT (WEST) PROCEED UNTIL TURNING RIGHT TO R56. PROCEED ALONG R56 AND PASS UMZIMKULU, IXOPO, RICHMOND, AND AT PIETERMARITZBURG EITHER TURN LEFT INTO COLLEGE ROAD OR TURN LEFT INTO COMMERCIAL ROAD UNTIL JOINING LONGMARKET STREET INTO APPROVED TAXI RANK IN PIETERMARITZBURG. OFFLOAD, LOAD AND RETURN ALONG THE FORWARD ROUTE IN REVERSE. ONLY DROP OFF AT MZIMKHULU, IXOPO AND RICHMOND.		
12.27	22026D7204W610052027 - HARDING TO WELKOM FROM APPROVED TAXI RANK IN HARDING PROCEED ALONG HAWKINS STREET INTO N2, JOIN R56, PASS UMZIMKHULU, RICHMOND, THORNVILLE, AND JOIN ALEXANDRA ROAD INTO COMMERCIAL STREET IN PIETERMARITZBURG, JOIN N3 AND PASS HOWICK, MOOI RIVER, HARRISMITH, JOIN N5 AND PASS BETHLEHEM, SENEKAL, WINBURG, JOIN R73 TO VIRGINIA INTO WELKOM TAXI RANK. OFFLOAD, LOAD AND RETURN ALONG THE FORWARD ROUTE IN REVERSE.		

		<b>transport</b> Department: Transport Province of KwaZulu-Natal		GAZETTE LGKZNG49-2023-MAR REGION: ALL		
1)	Application Nun	nber: APP0151691	2)	Gazette Number: LGKZNG49-2023-MAR		
3)	Applicant: EK N ID NO. 82050453 Association: MT		4)	Applicant Address: WARD 10 MATHULINI TRIBAL AUTHORITY NYANGWINI AREA HIBBERDENE 4220		
5)	Existing Licence ID NO. NOT APF	e Holder: NOT APPLICABLE PLICABLE	6)	Existing Licence Holder Address: NOT APPLICABLE		
7)	Type of applicat	tion: NEW OPERATING LICENCE	8)	Operating Licence Number: NOTAVAILABLE		
9)	Vehicle Type: M		10)	1 X 15 (SEATED) + 0 (STANDING)		
11)	Region: UGU-O	GWINI	.,			
12.1	22064C21004R1	0049099 - MTWALUME TO DURBAN METRO				
	MOORE ROAD C		ETNA LANE A	G THE N2, INTO M4 (ALBERT LUTHULI FREEWAY), LEFT INTO ND PROCEED TO AN APPROVED TAXI RANK AT THE CORNER OF		
	STREET, RIGHT			NGATE ROAD, LEFT INTO WARWICK AVENUE, RIGHT INTO ALICE UTHULI FREEWAY) ALONG THE M4, INTO THE M2 AND PROCEED		
12.2	22064C2100HE0	0049100 - MTWALUME TO PORT SHEPSTONE				
	FROM MTWALUME TAXI RANK, ALONG ISIPOFU ROAD TO OLD MAIN ROAD (PORT SHEPSTONE AND HIBBERDENE) LEFT INTO HIBBERDENE SPAR TAXI RANK (DROP AND PICK UP) LEFT INTO PORT SHEPSTONE OLD MAIN ROAD, TURN RIGHT INTO BAISLY STREET, RIGHT INTO CONNOR STREET, LEFT INTO REYNOLD STREET, LEFT INTO NELSON MANDELA AVENUE, RIGHT INTO PORT SHEPSTONE TAXI RANK. OR ALONG MAIN ROAD, RIGHT INTO ANGLICAN CHURCH ROAD, LEFT INTO NELSON MANDELA AVENUE, RIGHT INTO PORT SHEPSTONE TAXI RANK. OR					
	ALONG MARBUR	RGH ROAD INTO INDUSTRIAL AREA, DROP AND PICK AN	ND RETURN IN	ITO PORT SHEPSTONE TAXI RANK ALONG THE SAME ROUTE.		
	RETURN JOURNEY ALONG NELSON MANDELA AVENUE RIGHT INTO REYNOLD STREET, LEFT INTO ACKEN STREET LEFT INTO DURBAN OLD MAIN ROAD TO HIBBERDENE AND INTO ISIPOFU OLD MAIN ROAD TO UMZUMBE MAGESTERIAL DISTRICT COURT AT TURTON INTO MTWALUME TAXI RANK. OR					
	LEFT INTO ISIPC	DFU ROAD TO MABHELENI SHAYA MOYA TAXI RANK, DF	ROP AND PICH	UP, AND RETURN TO MTWALUME TAXI RANK.		
	FROM MTWALUME TAXI RANK ALONG KWAHLONGWA TRIBAL AUTHORITY ROAD, RIGHT INTO PORT SHEPSTONE OLD MAIN ROAD, RIGHT INTO BAISLY STREET, LEFT INTO CONNOR STREET ALONG RIGHT INTO REYNOLD STREET INTO PORT SHEPSTONE TAXI RANK AND RETURN ALONG SAME ROUTE INTO REVERSE.					
12.3	22064C22063U00047688 - 1.7 FROM MTWALUME TAXI RANK TO UMZUMBE					
	ALONG ISIPOFU ROAD P73 ALONG LEFT TURN INTO PEAKSTONE D895, ALONG LEFT TURN MSWILILI D946, ALONG RETURN FROM KWAHLONGWA STORE PICK AND DROP BACK TO MORRISONS CLINIC TAXI RANK D949 LEFT TURN INTO ETSHENI D950 PICK AND DROP ALONG KWAHLONGWA TRIBAL AUTHORITY TO HIBBERDENE. OR-					
		O CONNOR STREET ALONG RIGHT TURN TO REYNOLD		DNE OLD MAIN ROAD RIGHT TURN INTO BAISLY STREET ALONG NG LEFT TURN TO PORT SHEPSTONE TAXI RANK.		
		ROUTES AS ABOVE. ALL LOCAL ROUTES DROP AND PI	CK UPS.			
12.4	22064C22063V00	0047687 - MTWALUME TO HIBBERDENE				
12.5	INTO N2 FREEW	JME TAXI RANK TO HIBBERDENE LEFT TURN INTO UMZ /AY ALONG LEFT TURN INTO HIBBERDENE SPAR TAXI F 2049101 - MTWALUME TO UMZINTO		IN ROAD, RIGHT TURN INTO MTWALUME STATION 79 RIGHT TURN		
12.5						
	FROM MTWALUME TAXI RANK ALONG ISIPOFU OLD MAIN ROAD TO UMZINTO, RIGHT INTO MTWALUME STATION, NO 79, LEFT INTO N2 FREEWAY, LEFT INTO IFAFA BEACH, NO R84 (DROP AND PICK UP) AND RETURN TO N2 FREEWAY, ALONG N2, LEFT INTO PARK RYNIE AND PROCEED TO UMZINTO ALONG R104 WEST, RIGHT INTO UMZINTO AND PROCEED TO UMZINTO TAXI RANK. OR					
	FROM MTWALUME TAXI RANK LEFT INTO AND ALONG UMZINTO OLD MAIN ROAD, LEFT INTO ESPERANZA MAIN ROAD TO UMZINTO, RIGHT INTO UMZINTO MAIN ROAD AND PROCEED RIGHT INTO UMZINTO TAXI RANK. OR					
	PROCEED ALON	IG THE SAME ROUTE TO UMZINTO.	JRGH HOSPIT	AL, RIGHT TURN INTO SCOTTBURGH TAXI RANK, DROP OFF, AND		
	INTO N2 FREEW	DAD, R104 FROM UMZINTO, LEFT INTO PARK RYNIE ROA	AD RIGHT INT UME WEST SI	O N2 FREEWAY, LEFT INTO IFAFA BEACH, R84 DROP AND RETURN DE OF MTWALUME R79 LEFT INTO PORT SHESPTONE OLD MAIN		
		TAXI RANK ALONG MAIN ROAD RIGHT TURN INTO HIBE	BERDENE OLI	D MAIN RIGHT INTO MTWALUME TAXI RANK.		

		<b>transport</b> Department: Transport Province of KwaZulu-Natal		GAZETTE LGKZNG49-2023-MAR REGION: ALL
12.6	2206LS22066V10	047685 - MTWALUME TO UMZINTO		
	IFAFA BEACH NO		AY ALONG LEFT TURN INTO PARK RYNIE U	FT TURN INTO N2 FREEWAY LEFT TURN INTO MZINTO 104 ALONG WEST OF PARK RYNIE TO
	-OR-			
	RIGHT INTO UM SCOTTBURGH H	ME TAXI RANK LEFT TURN INTO UMZINTO OL ZINTO MAIN ROAD ALONG RIGHT TURN INTO IOSPITAL RIGHT TURN INTO SCOTTBURGH H ROP OFF RENISHAW STATION BACK TO UMZ	UMZINTO TAXI RANK OR RIGHT TURN INTO IOSPITAL RIGHT TURN INTO SCOTTBURGH	PARK RYNIE OLD MAIN ROAD ALONG
	BACK INTO N2 F	EY AD UMZINTO LEFT TURN INTO PARK RYNIE REEWAY LEFT TURN INTO UMZUMBE RIGHT URN INTO MTWALUME TAXI RANK.		
	-OR-			
	RETURN FROM RANK.	UMZINTO TAXI RANK ALONG MAIN ROAD RIG	HT TURN INTO HIBBERDENE OLD MAIN RO	AD ALONG RIGHT TURNS MTWALUME TAXI
12.7	2206LS22067A10	0047684 - MTWALUME TO PORT SHEPSTONE		
	DROP AND PICK	LEFT TURN INTO REYNOLD STREET ALONG	NE OLD MAIN ROAD ALONG RIGHT TURN INT	TO BAISLY STREET RIGHT TURN INTO CONNOR
	-OR-			
		N ROAD, RIGHT TURN INTO ANGLICAN CHUR NE TAXI RANK OR ALONG MARBURGH ROAL		N MANDELA AVENUE ALONG RIGHT TURN INTO ITO PORT SHEPSTONETAXI RANK.

		transport		GAZETTE
-9		Department:		LGKZNG49-2023-MAR
4		Transport Province of KwaZulu-Natal		REGION: ALL
1)	Application Nun	nber: APP0151693	2)	Gazette Number: LGKZNG49-2023-MAR
3)	Applicant: SZ N ID NO. 8401116 Association: KF		4)	Applicant Address: BOX 92 KRANSKOP 3268
5)	Existing Licence ID NO. NOT APP	e Holder: NOT APPLICABLE PLICABLE	6)	Existing Licence Holder Address: NOT APPLICABLE
7)	Type of applicat	tion: NEW OPERATING LICENCE	8)	Operating Licence Number: NOTAVAILABLE
9)	Vehicle Type: M	IINIBUS	10)	1 X 15 (SEATED) + 0 (STANDING)
11)	Region: UMGUN	IGUNDLOVU		
12.1	2202C722068T10	0054174 - KRANSKOP TO PIETERMARITZBURG AND RETURN		
	FROM KRANSKOP TAXI RANK TURN RIGHT ALWYN STREET AND JOIN MAIN ROAD, FROM MAIN ROAD TURN RIGHT R74 AND THEN TURN LEFT AHERNS R33 TO LEFT MISPAH R33 DELIVER PASSENGERS TO PIETERMARITZBURG ON R33 ROAD, PICK AND DROP NEW HANOVER, MPOLWENI UNTIL PIETERMARITZBURGIN CHURCH STREET AND DELIVER THE PASSENGERS TOWN TO MASUKWANA TAXI ASSOCIATION AND RETURN.			
12.2	2207KA1205GJ10054181 - KRANSKOP TO JOHANNESBURG AND RETURN.			
	FROM KRANSKOP TAXI RANK JOIN ALWYN STREET AND TURN RIGHT AT MAIN ROAD STRAIGHT TO R74 TURN RIGHT AT R74 PASS GREYTOWN TO WEENEN, JOIN R104 TO N11, FROM N11 TO N3 AND M1 IN JOHANNESBURG FROM M1 JOIN JOE SLOVO STREET TO ANDERSON STREET AND THEN TO COMMITION INTO WANDERES TAXI AND RETURN.			
12.3	2207KA22027Q1	0054167 - KRANSKOP TO STANGER AND RETURN.		
	FROM KRANSKOP TAXI RANK TO ALWYN STREET AND TURN TO MAIN ROAD, FROM MAIN ROAD TURN LEFT R74 PASS MAPHUMALO STRAIGHT TO STANGER AT STANGER R74 TURN RIGHT KINGSHAKA ROAD AND LEFT LINK ROAD FROM LINK ROAD TURN RIGHT TO BALCOMB STREET AND RIGHT TO STANGER TAXI RANK AND RETURN.			
12.4	MAIN ROAD AND	0054172 - KRANSKOP TO GREYTOWN. FROM KRANSKOP TA D TURN RIGHT R74 STRAIGHT TO GREYTOWN FROM DURBA EYTOWN TAXI RANK AND RETURN.	XI RANK N STREI	TURN RIGHT ALWYN STREET, FROM ALWYN STREET TURN RIGHT ET TURN LEFT MAIKLAND STREET AND TURN RIGHT SARGEANT
12.5	2207KA2206LS1	0054162 - KRANSKOP TO DURBAN AND RETURN:		
	STANGER. FROM ROAD AND TUR	M STANGER JOIN N2 STRAIGHT TO DURBAN FROM N2 TURN	LEFT T	I RIGHT TO MAIN ROAD, AND THEN TURN LEFT TO R74 DOWN TO O M41 AND TURN LEFT TO M4, JOIN M17 FROM M4 TO UMNGENI GHT TO WARWICK AVENUE ROM M13 BEREA AND THEN JOIN M4
12.6	2207KA2206WA1	10054166 - FROM KRANSKOP TO MANDINI AND RETURN		
	R102, FROM R10	02 TOP P415 AND TURN RIGHT TO P459 AND LEFT MANDINI	TAXI RAI	
12.7	ROAD, FROM M			YTAXI RANK TURN RIGHT ALWYN STREET AND LEFT TO MAIN NE AND NSUZE AREA TO NKANDLA TURN RIGHT HADEBE STREET
12.8	2207KA2207KA0	0054169 - KRANSKOP TO MAPHUMALO AND RETURN.		
	DROP RIGHT TO	) KWAMAPHUMALO. FROM R74 TURN RIGHT D893 TO MAPHI		MAIN ROAD TURN LEFT R74 PASS KWAMXHOSA RANK PICK AND AXI RANK AND RETURN.
12.9	2207KA2207KA0	0054178 - KRANSKOP TO NTUNJAMBALI AND RETURN.		
	FROM KRANSKO AND DROP AND		TURN L	EFT TO MAIN ROAD STRAIGHT TO D1338 NTUNJAMBILI RANK PICK
12.10	2207KA2207KA0	0054180 - KRANSKOP TO NDONDONDWANE AND RETURN		
		OP TAXI RANK TURN RIGHT ALWYN STREET AND THEN TO N E TAXI RANK USING D881 AND RETURN - PICK AND DROP.	MAIN RO	AD , TAKE LEFT FROM ALWYN AND PASS NTUNJAMBILI TO
12.11	2207KA2207XJ10	0054164 - KRANSKOP TO EMPANGENI AND RETURN		
	FROM KRANSKOP TAXI RANK TO ALWYN STREET TURN RIGHT TO MAN ROAD AND THEN TURN LEFT TO P74, FROM P74 TURN LEFT AT KWAJIM TO P110, TURN LEFT TO R102, FROM P110 STRAIGHT TO GINGINDLOVU AND LEFT R66 TO RIGHT R102 AGAIN STRAIGHT TO EMPANGENI, AT EMPANGENI RAIL TAXI RANK OFF LOAD AND CONTINUE TO EMPANGENI TOP RANK, FROM EMPAMGENI RAIL TAXI RANK TURN RIGHT TO TANNER ROAD TO MAIN ROAD TO MAXWELL STREET AND THEN TURN LEFT TO BYNNE STREET AND TURN RIGHT TO EMPANGENI TOP RANK AND RETURN.			

		transport		GAZETTE	
2		Department:		LGKZNG49-2023-MAR	
4		Transport Province of KwaZulu-Natal		REGION: ALL	
	SAME SAME				
1)	••	nber: APP0151694	2)	Gazette Number: LGKZNG49-2023-MAR	
3)	Applicant: EK N ID NO. 82050453	393086	4)	Applicant Address: WARD 10	
	Association: M	TWALUME TAXI ASSOCIATION		MATHULINI TRIBAL AUTHORITY NYANGWINI AREA HIBBERDENE 4220	
5)	Existing Licence ID NO. NOT APP	e Holder: NOT APPLICABLE PLICABLE	6)	Existing Licence Holder Address: NOT APPLICABLE	
7)	Type of applicat	tion: NEW OPERATING LICENCE	8)	Operating Licence Number: NOTAVAILABLE	
9)	Vehicle Type: M	IINIBUS	10)	1 X 15 (SEATED) + 0 (STANDING)	
11)	Region: UGU-O				
12.1		0049099 - MTWALUME TO DURBAN METRO			
	FROM MTWALUME TAXI RANK, TURTON, ALONG ISIPOFU ROAD UP TO THE N2 ALONG THE N2, INTO M4 (ALBERT LUTHULI FREEWAY), LEFT INTO MOORE ROAD OFF-RAMP, RIGHT INTO WARWICK AVENUE, LEFT INTO ETNA LANE AND PROCEED TO AN APPROVED TAXI RANK AT THE CORNER OF CANONGATE ROAD AND WARWICK AVENUE AND RETURN AS PER 1.1.				
	FROM AN APPROVED TAXI RANK AT THE CORNER OF WARWICK AVENUE AND CAONGATE ROAD, LEFT INTO WARWICK AVENUE, RIGHT INTO ALICE STREET, RIGHT INTO MARKET ROAD, LEFT INTO MOORE ROAD, INTO M4 (ALBERT LUTHULI FREEWAY) ALONG THE M4, INTO THE M2 AND PROCEED AS DESCRIBED IN 1, TO THE MTWALUME TAXI RANK.				
12.2	22064C2100HE0	0049100 - MTWALUME TO PORT SHEPSTONE			
	RANK (DROP AN		ROAD, TURN R	IEPSTONE AND HIBBERDENE) LEFT INTO HIBBERDENE SPAR TAXI IGHT INTO BAISLY STREET, RIGHT INTO CONNOR STREET, LEFT SHEPSTONE TAXI RANK.	
	ALONG MAIN RO	DAD, RIGHT INTO ANGLICAN CHURCH ROAD, LEFT IN	TO NELSON MA	NDELA AVENUE, RIGHT INTO PORT SHEPSTONE TAXI RANK.	
	OR ALONG MARBUR	RGH ROAD INTO INDUSTRIAL AREA, DROP AND PICK	AND RETURN I	TO PORT SHEPSTONE TAXI RANK ALONG THE SAME ROUTE.	
	AND INTO ISIPO			EN STREET LEFT INTO DURBAN OLD MAIN ROAD TO HIBBERDENE AT TURTON INTO MTWALUME TAXI RANK.	
		OFU ROAD TO MABHELENI SHAYA MOYA TAXI RANK,	DROP AND PICH	( UP, AND RETURN TO MTWALUME TAXI RANK.	
		, LEFT INTO CONNOR STREET ALONG RIGHT INTO R		GHT INTO PORT SHEPSTONE OLD MAIN ROAD, RIGHT INTO T INTO PORT SHEPSTONE TAXI RANK AND RETURN ALONG SAME	
12.3	22064C22063U0	0047688 - 1.7 FROM MTWALUME TAXI RANK TO UMZU	JMBE		
	STORE PICK AN			TURN MSWILILI D946, ALONG RETURN FROM KWAHLONGWA NTO ETSHENI D950 PICK AND DROP ALONG KWAHLONGWA	
	ALONG KWAHLO	O CONNOR STREET ALONG RIGHT TURN TO REYNOL		ONE OLD MAIN ROAD RIGHT TURN INTO BAISLY STREET ALONG NG LEFT TURN TO PORT SHEPSTONE TAXI RANK.	
	RETURN JOURN USE THE SAME	NEY ROUTES AS ABOVE. ALL LOCAL ROUTES DROP AND	PICK UPS.		
12.4	22064C22063V0	0047687 - MTWALUME TO HIBBERDENE			
	INTO N2 FREEW	AY ALONG LEFT TURN INTO HIBBERDENE SPAR TAX		IN ROAD, RIGHT TURN INTO MTWALUME STATION 79 RIGHT TURN	
12.5	22064C22066V10	0049101 - MTWALUME TO UMZINTO			
	INTO IFAFA BEA		12 FREEWAY, AL	FINTO MTWALUME STATION, NO 79, LEFT INTO N2 FREEWAY, LEFT ONG N2, LEFT INTO PARK RYNIE AND PROCEED TO UMZINTO	
	FROM MTWALU UMZINTO MAIN OR	ROAD AND PROCEED RIGHT INTO UMZINTO TAXI RA	NK.	FT INTO ESPERANZA MAIN ROAD TO UMZINTO, RIGHT INTO	
	RIGHT INTO PAI PROCEED ALON	NG THE SAME ROUTE TO UMZINTO.	BURGH HOSPIT	AL, RIGHT TURN INTO SCOTTBURGH TAXI RANK, DROP OFF, AND	
	INTO N2 FREEW ROAD ALONG IS OR	DAD, R104 FROM UMZINTO, LEFT INTO PARK RYNIE F IAY, LEFT INTO UMZUMBE RIGHT TURN ALONG MTW/ SIPOFU ROAD, RIGHT INTO MTWALUME TAXI RANK.	ALUME WEST SI	O N2 FREEWAY, LEFT INTO IFAFA BEACH, R84 DROP AND RETURN DE OF MTWALUME R79 LEFT INTO PORT SHESPTONE OLD MAIN	
		TAXI RANK ALONG MAIN ROAD RIGHT TURN INTO H	IBBERDENE OLI	D MAIN RIGHT INTO MTWALUME TAXI RANK.	

		<b>transport</b> Department: Transport Province of KwaZulu-Natal		GAZETTE LGKZNG49-2023-MAR REGION: ALL
12.6	2206LS22066V10	0047685 - MTWALUME TO UMZINTO		
	IFAFA BEACH N		WAY ALONG LEFT TURN INTO PARK RYNIE U	FT TURN INTO N2 FREEWAY LEFT TURN INTO MZINTO 104 ALONG WEST OF PARK RYNIE TO
	-OR-			
	RIGHT INTO UM SCOTTBURGH H	ZINTO MAIN ROAD ALONG RIGHT TURN INTO	LD MAIN ROAD ALONG LEFT TURN INTO ESP D UMZINTO TAXI RANK OR RIGHT TURN INTO HOSPITAL RIGHT TURN INTO SCOTTBURGH ZINTO TAXI RANK.	PARK RYNIE OLD MAIN ROAD ALONG
	BACK INTO N2 F	DAD UMZINTO LEFT TURN INTO PARK RYNIE	ROAD RIGHT TURN INTO N2 FREEWAY ALOI I TURN ALONG MTWALUME 79 LEFT TURN IN	
	-OR-			
	RETURN FROM RANK.	UMZINTO TAXI RANK ALONG MAIN ROAD RI	GHT TURN INTO HIBBERDENE OLD MAIN ROA	AD ALONG RIGHT TURNS MTWALUME TAXI
12.7	2206LS22067A10	0047684 - MTWALUME TO PORT SHEPSTONE	1	
	DROP AND PICK	( UP THEN TURN LEFT INTO PORT SHEPSTO I LEFT TURN INTO REYNOLD STREET ALONO	PORT SHEPSTONE AND HIBBERDENE TURN INE OLD MAIN ROAD ALONG RIGHT TURN INT & LEFT TURN INTO NELSON MANDELA AVENU	TO BAISLY STREET RIGHT TURN INTO CONNOR
	-OR-			
			RCH ROAD ALONG LEFT TURN INTO NELSON D INTO FACTORIES DROP AND PICK BACK IN	N MANDELA AVENUE ALONG RIGHT TURN INTO ITO PORT SHEPSTONETAXI RANK.

		transport		GAZETTE	
Ź		Department:			
		Transport		REGION: ALL	
	AND SALKEDER SALKE	Province of KwaZulu-Natal		REGION. ALL	
1)	••	nber: APP0151695	2)	Gazette Number: LGKZNG49-2023-MAR	
3)	Applicant: PS N ID NO. 84050953 Association: MT		4)	Applicant Address: WARD 10 MATHULINI TRIBAL AUTHORITY NYANGWINI AREA HIBBERDENE 4220	
5)	Existing Licence ID NO. NOT APP	e Holder: NOT APPLICABLE PLICABLE	6)	Existing Licence Holder Address: NOT APPLICABLE	
7)	Type of applicat	tion: NEW OPERATING LICENCE	8)	Operating Licence Number: NOTAVAILABLE	
9)	Vehicle Type: M	IINIBUS	10)	1 X 15 (SEATED) + 0 (STANDING)	
11)	Region: UGU-O				
12.1		0049099 - MTWALUME TO DURBAN METRO			
	FROM MTWALUME TAXI RANK, TURTON, ALONG ISIPOFU ROAD UP TO THE N2 ALONG THE N2, INTO M4 (ALBERT LUTHULI FREEWAY), LEFT INTO MOORE ROAD OFF-RAMP, RIGHT INTO WARWICK AVENUE, LEFT INTO ETNA LANE AND PROCEED TO AN APPROVED TAXI RANK AT THE CORNER OF CANONGATE ROAD AND WARWICK AVENUE AND RETURN AS PER 1.1.				
	FROM AN APPROVED TAXI RANK AT THE CORNER OF WARWICK AVENUE AND CAONGATE ROAD, LEFT INTO WARWICK AVENUE, RIGHT INTO ALICE STREET, RIGHT INTO MARKET ROAD, LEFT INTO MOORE ROAD, INTO M4 (ALBERT LUTHULI FREEWAY) ALONG THE M4, INTO THE M2 AND PROCEED AS DESCRIBED IN 1, TO THE MTWALUME TAXI RANK.				
12.2	22064C2100HE0	0049100 - MTWALUME TO PORT SHEPSTONE			
	RANK (DROP AN	ME TAXI RANK, ALONG ISIPOFU ROAD TO OLD MAIN RO/ ID PICK UP) LEFT INTO PORT SHEPSTONE OLD MAIN RO STREET, LEFT INTO NELSON MANDELA AVENUE, RIGHT	AD, TURN R	IEPSTONE AND HIBBERDENE) LEFT INTO HIBBERDENE SPAR TAXI IGHT INTO BAISLY STREET, RIGHT INTO CONNOR STREET, LEFT SHEPSTONE TAXI RANK.	
	ALONG MAIN RO			NDELA AVENUE, RIGHT INTO PORT SHEPSTONE TAXI RANK. ITO PORT SHEPSTONE TAXI RANK ALONG THE SAME ROUTE.	
				EN STREET LEFT INTO DURBAN OLD MAIN ROAD TO HIBBERDENE AT TURTON INTO MTWALUME TAXI RANK.	
		OFU ROAD TO MABHELENI SHAYA MOYA TAXI RANK, DR	OP AND PICH	( UP, AND RETURN TO MTWALUME TAXI RANK.	
	FROM MTWALU	, LEFT INTO CONNOR STREET ALONG RIGHT INTO REYN		GHT INTO PORT SHEPSTONE OLD MAIN ROAD, RIGHT INTO T INTO PORT SHEPSTONE TAXI RANK AND RETURN ALONG SAME	
12.3	22064C22063U0	0047688 - 1.7 FROM MTWALUME TAXI RANK TO UMZUMB	E		
	STORE PICK AN	I ROAD P73 ALONG LEFT TURN INTO PEAKSTONE D895, D DROP BACK TO MORRISONS CLINIC TAXI RANK D949 I RITY TO HIBBERDENE.	ALONG LEFT LEFT TURN I	TURN MSWILILI D946, ALONG RETURN FROM KWAHLONGWA NTO ETSHENI D950 PICK AND DROP ALONG KWAHLONGWA	
	ALONG KWAHLO	D CONNOR STREET ALONG RIGHT TURN TO REYNOLD S		ONE OLD MAIN ROAD RIGHT TURN INTO BAISLY STREET ALONG NG LEFT TURN TO PORT SHEPSTONE TAXI RANK.	
		ROUTES AS ABOVE. ALL LOCAL ROUTES DROP AND PIC	K UPS.		
12.4		0047687 - MTWALUME TO HIBBERDENE			
		JME TAXI RANK TO HIBBERDENE LEFT TURN INTO UMZII /AY ALONG LEFT TURN INTO HIBBERDENE SPAR TAXI R/		IN ROAD, RIGHT TURN INTO MTWALUME STATION 79 RIGHT TURN	
12.5	22064C22066V1	0049101 - MTWALUME TO UMZINTO			
	INTO IFAFA BEA		REEŴAY, AL	TINTO MTWALUME STATION, NO 79, LEFT INTO N2 FREEWAY, LEFT ONG N2, LEFT INTO PARK RYNIE AND PROCEED TO UMZINTO	
	FROM MTWALU UMZINTO MAIN OR	ROAD AND PROCEED RIGHT INTO UMZINTO TAXI RANK.		FT INTO ESPERANZA MAIN ROAD TO UMZINTO, RIGHT INTO	
	RIGHT INTO PAI PROCEED ALON	IG THE SAME ROUTE TO UMZINTO.	RGH HOSPIT	AL, RIGHT TURN INTO SCOTTBURGH TAXI RANK, DROP OFF, AND	
	INTO N2 FREEW	DAD, R104 FROM UMZINTO, LEFT INTO PARK RYNIE ROA		O N2 FREEWAY, LEFT INTO IFAFA BEACH, R84 DROP AND RETURN DE OF MTWALUME R79 LEFT INTO PORT SHESPTONE OLD MAIN	
	FROM UMZINTO TAXI RANK ALONG MAIN ROAD RIGHT TURN INTO HIBBERDENE OLD MAIN RIGHT INTO MTWALUME TAXI RANK.				

		<b>transport</b> Department: Transport Province of KwaZulu-Natal		GAZETTE LGKZNG49-2023-MAR REGION: ALL
12.6	2206LS22066V10	0047685 - MTWALUME TO UMZINTO		
	IFAFA BEACH N		WAY ALONG LEFT TURN INTO PARK RYNIE U	FT TURN INTO N2 FREEWAY LEFT TURN INTO MZINTO 104 ALONG WEST OF PARK RYNIE TO
	-OR-			
	RIGHT INTO UM SCOTTBURGH H	ZINTO MAIN ROAD ALONG RIGHT TURN INTO	LD MAIN ROAD ALONG LEFT TURN INTO ESP D UMZINTO TAXI RANK OR RIGHT TURN INTO HOSPITAL RIGHT TURN INTO SCOTTBURGH ZINTO TAXI RANK.	PARK RYNIE OLD MAIN ROAD ALONG
	BACK INTO N2 F	DAD UMZINTO LEFT TURN INTO PARK RYNIE	ROAD RIGHT TURN INTO N2 FREEWAY ALOI I TURN ALONG MTWALUME 79 LEFT TURN IN	
	-OR-			
	RETURN FROM RANK.	UMZINTO TAXI RANK ALONG MAIN ROAD RI	GHT TURN INTO HIBBERDENE OLD MAIN ROA	AD ALONG RIGHT TURNS MTWALUME TAXI
12.7	2206LS22067A10	0047684 - MTWALUME TO PORT SHEPSTONE	1	
	DROP AND PICK	( UP THEN TURN LEFT INTO PORT SHEPSTO I LEFT TURN INTO REYNOLD STREET ALONO	PORT SHEPSTONE AND HIBBERDENE TURN INE OLD MAIN ROAD ALONG RIGHT TURN INT & LEFT TURN INTO NELSON MANDELA AVENU	TO BAISLY STREET RIGHT TURN INTO CONNOR
	-OR-			
			RCH ROAD ALONG LEFT TURN INTO NELSON D INTO FACTORIES DROP AND PICK BACK IN	N MANDELA AVENUE ALONG RIGHT TURN INTO ITO PORT SHEPSTONETAXI RANK.

		transport			GAZETTE
2		Department:			LGKZNG49-2023-MAR
		Transport			
	ANNALMAN SAME	Province of KwaZulu-Natal			REGION: ALL
1)	Application Nur	nber: APP0151696	2)	Gazette Numb	ber: LGKZNG49-2023-MAR
3)	Applicant: S GA ID NO. 93122262 Association: KL		4)	Applicant Add EMANZINI AB LADYSMITH	
				3370	
5)	ID NO. NOT APP	e Holder: NOT APPLICABLE PLICABLE	6)	NOT APPLICA	nce Holder Address: BLE
7)	Type of application	tion: NEW OPERATING LICENCE	8)	Operating Lic	ence Number: NOTAVAILABLE
9)	Vehicle Type: N	IINIBUS	10)	1 X 14 (SEATE	ED) + 0 (STANDING)
11)	Region: UTHUK	ELA			
12.1	FROM LYELL ST PROCEED ALON STREET, ALONO INTO HIGH STR	IG R616, TURN LEFT INTO R74, TURN LEFT INT & WEST STREET, TURN LEFT INTO APPROVED EET, TURN RIGHT INTO SHAWATT STREET, TU IT INTO R616, PROCEED ALONG R616, TURN L	REET, ALONG LYELL S TO KINGSWAY STREE TAXI RANK IN BERG' IRN RIGHT INTO SOU	T, TURN RIGHT IN /ILLE OUTBOUND: TH STREET, TURN	FROM APPROVED TAXI RANK IN BERGVILLE, LEFT INTO KINGSWAY STREET, TURN RIGHT INTO
12.2	2100BF2100F51	0051118 - LADYSMITH TO NEWCASTLE.			
	INBOUND.				
	ROAD TURN INT	REET TAXI RANK TURN LEFT INTO QUEEN ST O NEWCASTLE ROAD INTO N11 AND PROCEE EET TURN RIGHT INTO NEWCASTLE RANK INTO	D ALONG NEWCASTL		N LEFT INTO CRAWSHAW ROAD, CRAWSHAW TURN LEFT INTO ATTEN STREET AND TURN INTO
	OUTBOUND.				
	NEWCASTLE RO	TLE TAXI RANK IN TERMINUS STREET AND TU DAD N11. PROCEED ALONG NEWCASTLE ROAI TURN RIGHT INTO ALFRED STREET AND TUR	D N11 TURN RIGHT IN	TO THOMPSON RO	N RIGHT INTO ATTEN STREET, TURN RIGHT INTO DAD ALONG THOMPSON ROAD INTO ILLING ROAD YELL STREET TAXI RANK.
12.3	2100BF2202C71	0051117 - LADYSMITH TO GREYTOWN.			
	INBOUND.				
	INTO R103 AND				N LEFT INTO N11 AND PROCEED ALONG N11 AND N INTO UMHLANGEINI TAXI RANK IN GREYTOWN.
	OUTBOUND.				
	INTO R74 TURN RANK.	RIGHT INTO R103 PROCEED ALONG R103 ANE			D PROCEED ALONG MUDEN ROAD AND TURN ALONG N11, TURN INTO LYELL STREET TAXI
12.4		0051113 - LADYSMITH TO HARRISMITH.			
	INBOUND.				
	FROM LYELL ST LYELL STREET INTO PORT ROA		TURN LEFT INTO LY	LL STREET, TURN	ET, TURN RIGHT INTO PORT ROAD, OR FROM I RIGHT INTO KING STREET, ALONG KING STREET, IARRISMITH ROAD R103, INTO HARRISMITH TAXI
	OUTBOUND.				
		IITH TAXI RANK IN MARCHECHNIA STREET CO DAD R103, INTO PORT ROAD, INTO KING STRE			SMITH STREET ROAD R103, PROCEED ALONG INTO LYELL STREET RANK.
12.5	FROM LYELL ST	TO R616 PROCEED ALONG R616 TURN LEFT IN	REET, TURN LEFT IN		TURN LEFT INTO N11 AND PROCEED ALONG N11, AND TURN LEFT INTO R74 AND TURN RIGHT
		ON TAXI RANK TURN LEFT INTO R74, TURN RI O N11 AND PROCEED ALONG N11 AND TURN II			ITURN RIGHT INTO R616 TURN LEFT INTO R103 NK.
12.6	2100BF2207BP1	0051119 - LADYSMITH TO DUNDEE.			
	INBOUND.				
	ROAD N11 PRO AND TURN RIGH	REET TAXI RANK TURN LEFT INTO QUEEN STI CEED ALONG NEWCASTLE ROAD N11 AND TUI IT INTO R68 KARILANDMAN STREET, TURN LE AND TURN LEFT INTO DUNDEE TAXI RANK.	RN RIGHT INTO R602	ROAD ELANDSLAA	AGTE ALONG R602 ROAD TURN RIGHT INTO R614
	OUTBOUND.				
	R68 TURN RIGH	T INTO KARILANDMAN STREET R68 TURN LEF DAD N11 AND PROCEED ALONG NEWCASTLE F ND DROP OFF AND TURN RIGHT INTO ALFRED	T INTO R614 AND PR ROAD N11 TURN LEF	DCEED ALONG R61 INTO THOMPSON	

		transport	
1		Transport	LGKZNG49-2023-MAR
	Annual Court	Province of KwaZulu-Natal	REGION: ALL
12.7	INBOUND FROM INTO HARRISMIT ALONG MAMLOO APPROVED TAX ROAD, PROCEE	"H R103, ALONG HARRISMITH R103 ROAE DT STREET INTO PHUTHADITSHABA COR I RANK IN PHUTHADITSHABA, CORNER M D ALONG R527 ROAD, INTO MARCKECHN	INTO QUEEN STREET, TURN LEFT INTO DEATE STREET, INTO HARRISMITH ROAD, TURN LEFT D, INTO R527 PROCEED R527, TURN LEFT INTO MOMLOOT STREET QWAQWA, PROCEED INER MAMDOI STREET AND MOTEBANG STREET TAXI RANK IN QWAQWA OUTBOUND FROM MAMDOI STREET AND MOTEGANG STREET, INTO MAMPOI STREET, TURN RIGHT INTO R527 IIA STREET, INTO HARRISMITH ROAD R103, PROCEED ALONG HARRISMITH R103, INTO PORT ET, TURN RIGHT INTO LYELL STREET TAXI RANK
12.8		0051120 - LADYSMITH TO DURBAN	
	R103 TURN LEFT ALONG CROMPT	INTO N3 AND PROCEED ALONG AND TU	N STREET, TURN INTO LYELL STREET, TURN INTO N11 AND INTO R103 AND PROCEED ALONG JRN LEFT INTO PINETOWN OLD MAIN ROAD, TURN INTO CROMPTON ROAD AND DROP OFF NG N3 INTO OLD DUTCH ROAD TURN INTO ALICE STREET TURN LEFT INTO UMNGENI ROAD 'TAXI RANK.
			RST AVENUE AND JOIN EPSOME ROAD INTO UMNGENI ROAD AND TURN RIGHT INTO ND TURN RIGHT INTO N11 TURN INTO LYELL STREET TAXI RANK.
12.9	FROM LYELL ST INTO R103, PRO TURN LEFT INTO RIGHT INTO CHU OUTBOUND:	CEED ALONG R103, TURN LEFT INTO N3, ) BOOM STREET, LEFT INTO RETIEF STRI )RCH STREET, TURN RIGHT INTO OTTO L	BURG EN STREET, TURN LEFT INTO LYELL STREET, ALONG LYELL STREET, TURN LEFT INTO N11, PROCEED ALONG N3, TURN RIGHT INTO CHURCH STREET, TURN RIGHT INTO EAST STREET, EET, TURN RIGHT INTO PIETERMARITZ STREET, TURN LEFT INTO BOSHOFF STREET, TURN LANE, TURN LEFT INTO PIETERMARITZ STREET, TURN LEFT INTO POSHOFF STREET TAXI CH STREET, TURN LEFT INTO WEST STREET. TURN RIGHT INTO VICTORIA STREET, TURN
	LEFT INTO BOSH	IOFF STREET, INTO THE CIRCLE, PROCE	LED ALONG, TURN LEFT INTO N3 FREEWAY, PROCEED ALONG N3 FREEWAY, TURN LEFT INTO LYELL STREET, ALONG LYELL STREET, TURN RIGHT INTO LYELL STREET TAXI RANK
12.10	2202DH2202DH0	0051110 - LADYSMITH TO WEENEN.	
	INBOUND.		
	ALONG N11, INT		EN STREET, TURN LEFT INTO LYELL STREET, ALONG LYELL STREET, TURN LEFT INTO N11, EFT INTO R74, PROCEED ALONG R74, TURN LEFT INTO ANDRIES PRETORIUS STREET, TURN REET TAXI RANK IN WEENEN.
	OUTBOUND.		
		EED AND TURN RIGHT INTO R103, PROC	FT INTO BOSHOFF STREET, TURN LEFT INTO ANDRIES PRETORIOUS STREET, TURN RIGHT EED INTO R103, TURN LEFT INTO N11, INTO LYELL STREET, TURN EIGHT INTO LYELL STREET
12.11	2202DH2202EN1	0051257 - LADYSMITH TO ESTCOURT.	
	INBOUND.		
		REET TAXI RANK, TURN LEFT INTO QUEE T, TURN LEFT INTO ESTCOURT TAXI RAI	EN STREET, TURN LEFT INTO LYELL STREET, TURN LEFT INTO R103, PROCEED R103 INTO NK.
	OUTBOUND.		
			ORA STREET, TURN LEFT INTO HARDING STREET, INTO R103, PROCEED ALONG R103, TURN EET, AND TURN RIGHT INTO LYELL STREET.

		<b>transport</b> Department: Transport Province of KwaZulu-Natal		GAZETTE LGKZNG49-2023-MAR REGION: ALL	
1)	Application Nur	nber: APP0151698	2)	Gazette Number: LGKZNG49-2023-MAR	
3)	Applicant: V MT ID NO. 4801045 Association: CO		4)	Applicant Address: PO BOX 1264 WASBANK 2920	
5)	Existing Licenc ID NO. NOT APP	e Holder: NOT APPLICABLE PLICABLE	6)	Existing Licence Holder Address: NOT APPLICABLE	
7)	Type of applica	tion: NEW OPERATING LICENCE	8)	Operating Licence Number: LGKZN0303001197	
9)	Vehicle Type: N	IINIBUS	10)	1 X 14 (SEATED) + 0 (STANDING)	
11)	Region: UTHUK	ELA			
12.1		0053199 - NKUZI TO WASBANK NK (LOCATION) TURN RIGHT INTO WASBANK ROAD, TUF	RN RIGHT INT	O WASBANK AND PROCEED TO WASBANK TAXI RANK AND	
12.2		0053200 - UITVAL TO DOUGLAS AXI RANK, INTO UITVAL ROAD INTO HLATHI ROAD AND	PROCEED TO	O DOUGLAS TAXI RANK AND RETURN.	
12.3	2207BP2207BP0	0053201 - WASBANK TO DUNDEE			
	WASBANK TAXI RANK, TURN RIGHT INTO P33-1 INTO P33 2 AND TO DUNDEE TAXI RANK AND RETURN.				
12.4	2207BP2207BP00053194 - UITVAL TO DUNDEE: FROM UITVAL TAXI RANK TURN LEFT, TURN RIGHT INTO DIVAL FROM DIVAL TURN LEFT INTO LIMEHILL, INTO THOLENI, TURN LEFT INTO WASBANK ROAD, TURN RIGHT INTO DUNDEE ROAD, INTO VICTORIA STREET, TURN LEFT INTO DUNDEE RANK AND RETURN. ALTERNATIVE ROUTE FROM UITVAL TAXI RANK, TURN RIGHT INTO LADYSMITH ROAD, TURN RIGHT INTO STANFORD ROAD, TURN RIGHT INTO STANFORD ROAD, TURN LEFT INTO THOLENI ROAD, TURN LEFT INTO WASBANK ROAD, TURN RIGHT INTO DUNDEE ROAD INTO VICTORIA STREET, TURN LEFT INTO DUNDEE TAXI RANK AND RETURN.				

		transport		GAZETTE	
- 9		Department:		LGKZNG49-2023-MAR	
4		Transport Province of KwaZulu-Natal		REGION: ALL	
1)	Application Nun	nber: APP0151699	2)	Gazette Number: LGKZNG49-2023-MAR	
3)	Applicant: QZ N ID NO. 85061060 Association: KF		4)	Applicant Address: BOX 92 KRANSKOP 3268	
5)	Existing Licence ID NO. NOT APF	e Holder: NOT APPLICABLE PLICABLE	6)	Existing Licence Holder Address: NOT APPLICABLE	
7)	Type of applicat	tion: NEW OPERATING LICENCE	8)	Operating Licence Number: NOTAVAILABLE	
9)	Vehicle Type: M	INIBUS	10)	1 X 15 (SEATED) + 0 (STANDING)	
11)	Region: UMGUN	IGUNDLOVU			
12.1	2202C722068T10	0054174 - KRANSKOP TO PIETERMARITZBURG AND RETURN	1		
	FROM KRANSKOP TAXI RANK TURN RIGHT ALWYN STREET AND JOIN MAIN ROAD, FROM MAIN ROAD TURN RIGHT R74 AND THEN TURN LEFT AHERNS R33 TO LEFT MISPAH R33 DELIVER PASSENGERS TO PIETERMARITZBURG ON R33 ROAD, PICK AND DROP NEW HANOVER, MPOLWENI UNTIL PIETERMARITZBURGIN CHURCH STREET AND DELIVER THE PASSENGERS TOWN TO MASUKWANA TAXI ASSOCIATION AND RETURN.				
12.2	2207KA1205GJ10054181 - KRANSKOP TO JOHANNESBURG AND RETURN.				
	FROM KRANSKOP TAXI RANK JOIN ALWYN STREET AND TURN RIGHT AT MAIN ROAD STRAIGHT TO R74 TURN RIGHT AT R74 PASS GREYTOWN TO WEENEN, JOIN R104 TO N11, FROM N11 TO N3 AND M1 IN JOHANNESBURG FROM M1 JOIN JOE SLOVO STREET TO ANDERSON STREET AND THEN TO COMMITION INTO WANDERES TAXI AND RETURN.				
12.3	2207KA22027Q1	0054167 - KRANSKOP TO STANGER AND RETURN.			
	STANGER AT ST			MAIN ROAD TURN LEFT R74 PASS MAPHUMALO STRAIGHT TO FROM LINK ROAD TURN RIGHT TO BALCOMB STREET AND RIGHT	
12.4	MAIN ROAD AND			TURN RIGHT ALWYN STREET, FROM ALWYN STREET TURN RIGHT ET TURN LEFT MAIKLAND STREET AND TURN RIGHT SARGEANT	
12.5	2207KA2206LS1	0054162 - KRANSKOP TO DURBAN AND RETURN:			
	STANGER. FROM ROAD AND TUR	M STANGER JOIN N2 STRAIGHT TO DURBAN FROM N2 TURN	LEFT T	N RIGHT TO MAIN ROAD, AND THEN TURN LEFT TO R74 DOWN TO O M41 AND TURN LEFT TO M4, JOIN M17 FROM M4 TO UMNGENI GHT TO WARWICK AVENUE ROM M13 BEREA AND THEN JOIN M4	
12.6	2207KA2206WA1	0054166 - FROM KRANSKOP TO MANDINI AND RETURN			
	R102, FROM R10	02 TOP P415 AND TURN RIGHT TO P459 AND LEFT MANDINI	TAXI RAI		
12.7	ROAD, FROM M			P TAXI RANK TURN RIGHT ALWYN STREET AND LEFT TO MAIN INE AND NSUZE AREA TO NKANDLA TURN RIGHT HADEBE STREET	
12.8	2207KA2207KA0	0054169 - KRANSKOP TO MAPHUMALO AND RETURN.			
		OP TAXI RANK JOIN ALWYN STREET AND RIGHT MAIN ROAD 9 KWAMAPHUMALO. FROM R74 TURN RIGHT D893 TO MAPH		MAIN ROAD TURN LEFT R74 PASS KWAMXHOSA RANK PICK AND FAXI RANK AND RETURN.	
12.9	2207KA2207KA0	0054178 - KRANSKOP TO NTUNJAMBALI AND RETURN.			
	FROM KRANSKO AND DROP AND		, TURN L	EFT TO MAIN ROAD STRAIGHT TO D1338 NTUNJAMBILI RANK PICK	
12.10	2207KA2207KA0	0054180 - KRANSKOP TO NDONDONDWANE AND RETURN			
	FROM KRANSKOP TAXI RANK TURN RIGHT ALWYN STREET AND THEN TO MAIN ROAD , TAKE LEFT FROM ALWYN AND PASS NTUNJAMBILI TO NDONDONWANE TAXI RANK USING D881 AND RETURN - PICK AND DROP.				
12.11	2207KA2207XJ10	0054164 - KRANSKOP TO EMPANGENI AND RETURN			
	FROM KRANSKOP TAXI RANK TO ALWYN STREET TURN RIGHT TO MAN ROAD AND THEN TURN LEFT TO P74, FROM P74 TURN LEFT AT KWAJIM TO P110, TURN LEFT TO R102, FROM P110 STRAIGHT TO GINGINDLOVU AND LEFT R66 TO RIGHT R102 AGAIN STRAIGHT TO EMPANGENI, AT EMPANGENI RAIL TAXI RANK OFF LOAD AND CONTINUE TO EMPANGENI TOP RANK, FROM EMPANGENI RAIL TAXI RANK TURN RIGHT TO TANNER ROAD TO MAIN ROAD TO MAXWELL STREET AND THEN TURN LEFT TO BYNNE STREET AND TURN RIGHT TO EMPANGENI TOP RANK AND RETURN.				

-		transport		GAZETTE	
2		Department:			
		Transport		REGION: ALL	
	ANALISANE SAME	Province of KwaZulu-Natal		REGION. ALL	
1)	Application Nur	nber: APP0151700	2)	Gazette Number: LGKZNG49-2023-MAR	
3)	Applicant: PS N ID NO. 8405095		4)	Applicant Address: WARD 10	
	Association: M	FWALUME TAXI ASSOCIATION		MATHULINI TRIBAL AUTHORITY NYANGWINI AREA HIBBERDENE 4220	
5)	Existing Licenc ID NO. NOT APP	e Holder: NOT APPLICABLE PLICABLE	6)	Existing Licence Holder Address: NOT APPLICABLE	
7)	Type of applica	tion: NEW OPERATING LICENCE	8)	Operating Licence Number: NOTAVAILABLE	
9)	Vehicle Type: N	IINIBUS	10)	1 X 15 (SEATED) + 0 (STANDING)	
11)	Region: UGU-O				
12.1		0049099 - MTWALUME TO DURBAN METRO			
	FROM MTWALUME TAXI RANK, TURTON, ALONG ISIPOFU ROAD UP TO THE N2 ALONG THE N2, INTO M4 (ALBERT LUTHULI FREEWAY), LEFT INTO MOORE ROAD OFF-RAMP, RIGHT INTO WARWICK AVENUE, LEFT INTO ETNA LANE AND PROCEED TO AN APPROVED TAXI RANK AT THE CORNER OF CANONGATE ROAD AND WARWICK AVENUE AND RETURN AS PER 1.1.				
	FROM AN APPROVED TAXI RANK AT THE CORNER OF WARWICK AVENUE AND CAONGATE ROAD, LEFT INTO WARWICK AVENUE, RIGHT INTO ALICE STREET, RIGHT INTO MARKET ROAD, LEFT INTO MOORE ROAD, INTO M4 (ALBERT LUTHULI FREEWAY) ALONG THE M4, INTO THE M2 AND PROCEED AS DESCRIBED IN 1, TO THE MTWALUME TAXI RANK.				
12.2	22064C2100HE0	0049100 - MTWALUME TO PORT SHEPSTONE			
	RANK (DROP AN		OAD, TURN R	IEPSTONE AND HIBBERDENE) LEFT INTO HIBBERDENE SPAR TAXI IGHT INTO BAISLY STREET, RIGHT INTO CONNOR STREET, LEFT SHEPSTONE TAXI RANK.	
		DAD, RIGHT INTO ANGLICAN CHURCH ROAD, LEFT INTO	NELSON MA	NDELA AVENUE, RIGHT INTO PORT SHEPSTONE TAXI RANK.	
		RGH ROAD INTO INDUSTRIAL AREA, DROP AND PICK AI	ND RETURN IN	NTO PORT SHEPSTONE TAXI RANK ALONG THE SAME ROUTE.	
	AND INTO ISIPC			EN STREET LEFT INTO DURBAN OLD MAIN ROAD TO HIBBERDENE AT TURTON INTO MTWALUME TAXI RANK.	
		DFU ROAD TO MABHELENI SHAYA MOYA TAXI RANK, DF	ROP AND PICH	( UP, AND RETURN TO MTWALUME TAXI RANK.	
		, LEFT INTO CONNOR STREET ALONG RIGHT INTO REY		GHT INTO PORT SHEPSTONE OLD MAIN ROAD, RIGHT INTO T INTO PORT SHEPSTONE TAXI RANK AND RETURN ALONG SAME	
12.3	22064C22063U0	0047688 - 1.7 FROM MTWALUME TAXI RANK TO UMZUM	BE		
	STORE PICK AN	I ROAD P73 ALONG LEFT TURN INTO PEAKSTONE D895 ID DROP BACK TO MORRISONS CLINIC TAXI RANK D949 RITY TO HIBBERDENE.	, ALONG LEFT LEFT TURN I	TURN MSWILILI D946, ALONG RETURN FROM KWAHLONGWA NTO ETSHENI D950 PICK AND DROP ALONG KWAHLONGWA	
	ALONG KWAHLO	ONGWA TRIBAL AUTHORITY ROAD RIGHT TURN INTO P O CONNOR STREET ALONG RIGHT TURN TO REYNOLD		ONE OLD MAIN ROAD RIGHT TURN INTO BAISLY STREET ALONG NG LEFT TURN TO PORT SHEPSTONE TAXI RANK.	
	RETURN JOURN	IEY ROUTES AS ABOVE. ALL LOCAL ROUTES DROP AND PI	CK UPS.		
12.4	22064C22063V0	0047687 - MTWALUME TO HIBBERDENE			
		JME TAXI RANK TO HIBBERDENE LEFT TURN INTO UMZ /AY ALONG LEFT TURN INTO HIBBERDENE SPAR TAXI F		NN ROAD, RIGHT TURN INTO MTWALUME STATION 79 RIGHT TURN	
12.5	22064C22066V1	0049101 - MTWALUME TO UMZINTO			
	INTO IFAFA BEA		FREEŴAY, AL	FINTO MTWALUME STATION, NO 79, LEFT INTO N2 FREEWAY, LEFT ONG N2, LEFT INTO PARK RYNIE AND PROCEED TO UMZINTO	
	FROM MTWALU	ME TAXI RANK LEFT INTO AND ALONG UMZINTO OLD M ROAD AND PROCEED RIGHT INTO UMZINTO TAXI RANK		EFT INTO ESPERANZA MAIN ROAD TO UMZINTO, RIGHT INTO	
	RIGHT INTO PAI PROCEED ALON	NG THE SAME ROUTE TO UMZINTO.	JRGH HOSPIT	AL, RIGHT TURN INTO SCOTTBURGH TAXI RANK, DROP OFF, AND	
	INTO N2 FREEW ROAD ALONG IS OR	DAD, R104 FROM UMZINTO, LEFT INTO PARK RYNIE RO. IAY, LEFT INTO UMZUMBE RIGHT TURN ALONG MTWAL SIPOFU ROAD, RIGHT INTO MTWALUME TAXI RANK.	UME WEST SI	O N2 FREEWAY, LEFT INTO IFAFA BEACH, R84 DROP AND RETURN DE OF MTWALUME R79 LEFT INTO PORT SHESPTONE OLD MAIN	
		TAXI RANK ALONG MAIN ROAD RIGHT TURN INTO HIB	BERDENE OLI	D MAIN RIGHT INTO MTWALUME TAXI RANK.	

		<b>transport</b> Department: Transport <b>Province of KwaZulu-Natal</b>	<b>GAZETTE</b> LGKZNG49-2023-MAR REGION: ALL	
12.6	2206LS22066V1	0047685 - MTWALUME TO UMZINTO		
	IFAFA BEACH N		RN INTO MTWALUME STATION NO.79,LEFT TURN INTO N2 FREEWAY LEFT TURN INTO ALONG LEFT TURN INTO PARK RYNIE UMZINTO 104 ALONG WEST OF PARK RYNIE TO UMZINTO TAXI RANK.	
	-OR-			
	RIGHT INTO UM SCOTTBURGH	IZINTO MAIN ROAD ALONG RIGHT TURN INTO U	IAIN ROAD ALONG LEFT TURN INTO ESPERANZA MAIN ROAD TO UMZINTO ALONG IZINTO TAXI RANK OR RIGHT TURN INTO PARK RYNIE OLD MAIN ROAD ALONG IPITAL RIGHT TURN INTO SCOTTBURGH TAXI RANK DROP OFF OR ALONG 'O TAXI RANK.	
	RETURN JOURNEY ALONG MAIN ROAD UMZINTO LEFT TURN INTO PARK RYNIE ROAD RIGHT TURN INTO N2 FREEWAY ALONG LEFT TURN INTO IFAFA BEACH 84 DROP BACK INTO N2 FREEWAY LEFT TURN INTO UMZUMBE RIGHT TURN ALONG MTWALUME 79 LEFT TURN INTO PORT SHEPSTONE OLD MAIN ROAD ALONG RIGHT TURN INTO MTWALUME TAXI RANK.			
	-OR-			
	RETURN FROM RANK.	UMZINTO TAXI RANK ALONG MAIN ROAD RIGHT	TURN INTO HIBBERDENE OLD MAIN ROAD ALONG RIGHT TURNS MTWALUME TAXI	
12.7	2206LS22067A1	0047684 - MTWALUME TO PORT SHEPSTONE		
	DROP AND PICH	K UP THEN TURN LEFT INTO PORT SHEPSTONE & LEFT TURN INTO REYNOLD STREET ALONG LE	IT SHEPSTONE AND HIBBERDENE TURN LEFT INTO HIBBERDENE SPAR TAXI RANK OLD MAIN ROAD ALONG RIGHT TURN INTO BAISLY STREET RIGHT TURN INTO CONNOR FT TURN INTO NELSON MANDELA AVENUE ALONG RIGHT TURN INTO PORT	
	-OR-			
			I ROAD ALONG LEFT TURN INTO NELSON MANDELA AVENUE ALONG RIGHT TURN INTO TO FACTORIES DROP AND PICK BACK INTO PORT SHEPSTONETAXI RANK.	

K		transport		GAZETTE
2		Department:		
		Transport		
	ANALASSAN ANALASSAN	Province of KwaZulu-Natal		REGION: ALL
1)	Application Nur	nber: APP0151703	2)	Gazette Number: LGKZNG49-2023-MAR
3)	Applicant: KV N ID NO. 94042063		4)	Applicant Address: UNIT 1 BLOCK C
		TWALUME TAXI ASSOCIATION		152 187 BALFOUR ROAD
				JACOBS 4052
5)		e Holder: NOT APPLICABLE	6)	Existing Licence Holder Address:
	ID NO. NOT APP	PLICABLE		NOT APPLICABLE
7)	Type of applicat	tion: NEW OPERATING LICENCE	8)	Operating Licence Number: NOTAVAILABLE
9)	Vehicle Type: M	IINIBUS	10)	1 X 15 (SEATED) + 0 (STANDING)
11)	Region: UGU-O	GWINI		
12.1	22064C21004R1	0049099 - MTWALUME TO DURBAN METRO		
	MOORE ROAD C		O ETNA LANE A	IG THE N2, INTO M4 (ALBERT LUTHULI FREEWAY), LEFT INTO ND PROCEED TO AN APPROVED TAXI RANK AT THE CORNER OF
	STREET, RIGHT			NGATE ROAD, LEFT INTO WARWICK AVENUE, RIGHT INTO ALICE UTHULI FREEWAY) ALONG THE M4, INTO THE M2 AND PROCEED
12.2		0049100 - MTWALUME TO PORT SHEPSTONE		
	RANK (DROP AN INTO REYNOLD		I ROAD, TURN R	IEPSTONE AND HIBBERDENE) LEFT INTO HIBBERDENE SPAR TAXI IGHT INTO BAISLY STREET, RIGHT INTO CONNOR STREET, LEFT SHEPSTONE TAXI RANK.
	or Along Main Ro Or	DAD, RIGHT INTO ANGLICAN CHURCH ROAD, LEFT IN	ITO NELSON MA	NDELA AVENUE, RIGHT INTO PORT SHEPSTONE TAXI RANK.
		RGH ROAD INTO INDUSTRIAL AREA, DROP AND PICK	AND RETURN IN	NTO PORT SHEPSTONE TAXI RANK ALONG THE SAME ROUTE.
	AND INTO ISIPO			EN STREET LEFT INTO DURBAN OLD MAIN ROAD TO HIBBERDENE AT TURTON INTO MTWALUME TAXI RANK.
		OFU ROAD TO MABHELENI SHAYA MOYA TAXI RANK,	DROP AND PICK	( UP, AND RETURN TO MTWALUME TAXI RANK.
		, LEFT INTO CONNOR STREET ALONG RIGHT INTO R		GHT INTO PORT SHEPSTONE OLD MAIN ROAD, RIGHT INTO T INTO PORT SHEPSTONE TAXI RANK AND RETURN ALONG SAME
12.3	22064C22063U0	0047688 - 1.7 FROM MTWALUME TAXI RANK TO UMZU	JMBE	
	STORE PICK AN			TURN MSWILILI D946, ALONG RETURN FROM KWAHLONGWA NTO ETSHENI D950 PICK AND DROP ALONG KWAHLONGWA
	ALONG KWAHLO	ONGWA TRIBAL AUTHORITY ROAD RIGHT TURN INTO O CONNOR STREET ALONG RIGHT TURN TO REYNOL		ONE OLD MAIN ROAD RIGHT TURN INTO BAISLY STREET ALONG NG LEFT TURN TO PORT SHEPSTONE TAXI RANK.
	RETURN JOURN	NEY ROUTES AS ABOVE. ALL LOCAL ROUTES DROP AND	PICK UPS.	
12.4	22064C22063V0	0047687 - MTWALUME TO HIBBERDENE		
	INTO N2 FREEW	AY ALONG LEFT TURN INTO HIBBERDENE SPAR TA		IN ROAD, RIGHT TURN INTO MTWALUME STATION 79 RIGHT TURN
12.5		0049101 - MTWALUME TO UMZINTO		
	INTO IFAFA BEA		2 FREEWAY, AL	FINTO MTWALUME STATION, NO 79, LEFT INTO N2 FREEWAY, LEFT ONG N2, LEFT INTO PARK RYNIE AND PROCEED TO UMZINTO
	FROM MTWALU UMZINTO MAIN OR	ROAD AND PROCEED RIGHT INTO UMZINTO TAXI RA	NK.	FT INTO ESPERANZA MAIN ROAD TO UMZINTO, RIGHT INTO
	PROCEED ALON	NG THE SAME ROUTE TO UMZINTO.	BURGH HOSPIT	AL, RIGHT TURN INTO SCOTTBURGH TAXI RANK, DROP OFF, AND
	INTO N2 FREEW	DAD, R104 FROM UMZINTO, LEFT INTO PARK RYNIE F		O N2 FREEWAY, LEFT INTO IFAFA BEACH, R84 DROP AND RETURN DE OF MTWALUME R79 LEFT INTO PORT SHESPTONE OLD MAIN
		TAXI RANK ALONG MAIN ROAD RIGHT TURN INTO H	IBBERDENE OLI	D MAIN RIGHT INTO MTWALUME TAXI RANK.

		<b>transport</b> Department: Transport Province of KwaZulu-Natal		GAZETTE LGKZNG49-2023-MAR REGION: ALL
12.6	2206LS22066V10	0047685 - MTWALUME TO UMZINTO		
	IFAFA BEACH N		WAY ALONG LEFT TURN INTO PARK RYNIE U	ET TURN INTO N2 FREEWAY LEFT TURN INTO IMZINTO 104 ALONG WEST OF PARK RYNIE TO
	-OR-			
	FROM MTWALUME TAXI RANK LEFT TURN INTO UMZINTO OLD MAIN ROAD ALONG LEFT TURN INTO ESPERANZA MAIN ROAD TO UMZINTO ALONG RIGHT INTO UMZINTO MAIN ROAD ALONG RIGHT TURN INTO UMZINTO TAXI RANK OR RIGHT TURN INTO PARK RYNIE OLD MAIN ROAD ALONG SCOTTBURGH HOSPITAL RIGHT TURN INTO SCOTTBURGH HOSPITAL RIGHT TURN INTO SCOTTBURGH TAXI RANK DROP OFF OR ALONG PENNINGTON DROP OFF RENISHAW STATION BACK TO UMZINTO TAXI RANK.			
	RETURN JOURNEY ALONG MAIN ROAD UMZINTO LEFT TURN INTO PARK RYNIE ROAD RIGHT TURN INTO N2 FREEWAY ALONG LEFT TURN INTO IFAFA BEACH 84 DROP BACK INTO N2 FREEWAY LEFT TURN INTO UMZUMBE RIGHT TURN ALONG MTWALUME 79 LEFT TURN INTO PORT SHEPSTONE OLD MAIN ROAD ALONG RIGHT TURN INTO MTWALUME TAXI RANK.			
	-OR-			
	RETURN FROM RANK.	UMZINTO TAXI RANK ALONG MAIN ROAD RI	GHT TURN INTO HIBBERDENE OLD MAIN RO	AD ALONG RIGHT TURNS MTWALUME TAXI
12.7	2206LS22067A10	0047684 - MTWALUME TO PORT SHEPSTONE	E	
	DROP AND PICK	UP THEN TURN LEFT INTO PORT SHEPSTO	PORT SHEPSTONE AND HIBBERDENE TURN INE OLD MAIN ROAD ALONG RIGHT TURN IN & LEFT TURN INTO NELSON MANDELA AVEN	TO BAISLY STREET RIGHT TURN INTO CONNOR
	-OR-			
			RCH ROAD ALONG LEFT TURN INTO NELSO D INTO FACTORIES DROP AND PICK BACK IN	N MANDELA AVENUE ALONG RIGHT TURN INTO NTO PORT SHEPSTONETAXI RANK.

1		transport		GAZETTE	
2		Department:			
		Transport		REGION: ALL	
	AUTOMALIA SUIT	Province of KwaZulu-Natal		REGION: ALL	
1)	Application Nur	nber: APP0151704	2)	Gazette Number: LGKZNG49-2023-MAR	
3)	Applicant: KV N ID NO. 9404206		4)	Applicant Address: UNIT 1 BLOCK C	
		TWALUME TAXI ASSOCIATION		152 187 BALFOUR ROAD	
				JACOBS	
5)		e Holder: NOT APPLICABLE	6)	4052 Existing Licence Holder Address:	
	ID NO. NOT APP	PLICABLE		NOT APPLICABLE	
7)	Type of applica	tion: NEW OPERATING LICENCE	8)	Operating Licence Number: NOTAVAILABLE	
7) 9)	Vehicle Type: N		8) 10)	1 X 15 (SEATED) + 0 (STANDING)	
11)	Region: UGU-O		,		
12.1	22064C21004R1	0049099 - MTWALUME TO DURBAN METRO			
	FROM MTWALUME TAXI RANK, TURTON, ALONG ISIPOFU ROAD UP TO THE N2 ALONG THE N2, INTO M4 (ALBERT LUTHULI FREEWAY), LEFT INTO MOORE ROAD OFF-RAMP, RIGHT INTO WARWICK AVENUE, LEFT INTO ETNA LANE AND PROCEED TO AN APPROVED TAXI RANK AT THE CORNER OF				
		DAD AND WARWICK AVENUE AND RETURN AS PER 1.1			
	FROM AN APPROVED TAXI RANK AT THE CORNER OF WARWICK AVENUE AND CAONGATE ROAD, LEFT INTO WARWICK AVENUE, RIGHT INTO ALICE STREET, RIGHT INTO MARKET ROAD, LEFT INTO MOORE ROAD, INTO M4 (ALBERT LUTHULI FREEWAY) ALONG THE M4, INTO THE M2 AND PROCEED AS DESCRIBED IN 1, TO THE MTWALUME TAXI RANK.				
12.2		0049100 - MTWALUME TO PORT SHEPSTONE			
	RANK (DROP AN INTO REYNOLD	ME TAXI RANK, ALONG ISIPOFU ROAD TO OLD MAIN R ND PICK UP) LEFT INTO PORT SHEPSTONE OLD MAIN F STREET, LEFT INTO NELSON MANDELA AVENUE, RIGH	ROAD, TURN R	IEPSTONE AND HIBBERDENE) LEFT INTO HIBBERDENE SPAR TAXI IGHT INTO BAISLY STREET, RIGHT INTO CONNOR STREET, LEFT SHEPSTONE TAXI RANK.	
	OR ALONG MAIN RO OR	DAD, RIGHT INTO ANGLICAN CHURCH ROAD, LEFT INTO	O NELSON MA	NDELA AVENUE, RIGHT INTO PORT SHEPSTONE TAXI RANK.	
		RGH ROAD INTO INDUSTRIAL AREA, DROP AND PICK A	ND RETURN IN	NTO PORT SHEPSTONE TAXI RANK ALONG THE SAME ROUTE.	
	AND INTO ISIPC			EN STREET LEFT INTO DURBAN OLD MAIN ROAD TO HIBBERDENE AT TURTON INTO MTWALUME TAXI RANK.	
	OR LEFT INTO ISIPO OR	DFU ROAD TO MABHELENI SHAYA MOYA TAXI RANK, D	ROP AND PICK	( UP, AND RETURN TO MTWALUME TAXI RANK.	
	FROM MTWALU	, LEFT INTO CONNOR STREET ALONG RIGHT INTO RE		GHT INTO PORT SHEPSTONE OLD MAIN ROAD, RIGHT INTO T INTO PORT SHEPSTONE TAXI RANK AND RETURN ALONG SAME	
12.3	22064C22063U0	0047688 - 1.7 FROM MTWALUME TAXI RANK TO UMZUN	1BE		
	STORE PICK AN			TURN MSWILILI D946, ALONG RETURN FROM KWAHLONGWA NTO ETSHENI D950 PICK AND DROP ALONG KWAHLONGWA	
	ALONG KWAHL	ONGWA TRIBAL AUTHORITY ROAD RIGHT TURN INTO R O CONNOR STREET ALONG RIGHT TURN TO REYNOLD		ONE OLD MAIN ROAD RIGHT TURN INTO BAISLY STREET ALONG NG LEFT TURN TO PORT SHEPSTONE TAXI RANK.	
	RETURN JOURN	IEY ROUTES AS ABOVE. ALL LOCAL ROUTES DROP AND P	ICK UPS.		
12.4	22064C22063V0	0047687 - MTWALUME TO HIBBERDENE			
		JME TAXI RANK TO HIBBERDENE LEFT TURN INTO UM. /AY ALONG LEFT TURN INTO HIBBERDENE SPAR TAXI		IN ROAD, RIGHT TURN INTO MTWALUME STATION 79 RIGHT TURN	
12.5	22064C22066V1	0049101 - MTWALUME TO UMZINTO			
	INTO IFAFA BEA		FREEWAY, AL	FINTO MTWALUME STATION, NO 79, LEFT INTO N2 FREEWAY, LEFT ONG N2, LEFT INTO PARK RYNIE AND PROCEED TO UMZINTO	
	FROM MTWALU UMZINTO MAIN OR	ROAD AND PROCEED RIGHT INTO UMZINTO TAXI RAN	K.	FT INTO ESPERANZA MAIN ROAD TO UMZINTO, RIGHT INTO	
	RIGHT INTO PA	NG THE SAME ROUTE TO UMZINTO.	URGH HOSPIT	AL, RIGHT TURN INTO SCOTTBURGH TAXI RANK, DROP OFF, AND	
	INTO N2 FREEW	DAD, R104 FROM UMZINTO, LEFT INTO PARK RYNIE RC		O N2 FREEWAY, LEFT INTO IFAFA BEACH, R84 DROP AND RETURN DE OF MTWALUME R79 LEFT INTO PORT SHESPTONE OLD MAIN	
		TAXI RANK ALONG MAIN ROAD RIGHT TURN INTO HIB	BERDENE OLD	D MAIN RIGHT INTO MTWALUME TAXI RANK.	

		<b>transport</b> Department: Transport Province of KwaZulu-Natal		GAZETTE LGKZNG49-2023-MAR REGION: ALL
12.6	2206LS22066V10	0047685 - MTWALUME TO UMZINTO		
	IFAFA BEACH N		WAY ALONG LEFT TURN INTO PARK RYNIE U	FT TURN INTO N2 FREEWAY LEFT TURN INTO MZINTO 104 ALONG WEST OF PARK RYNIE TO
	-OR-			
	FROM MTWALUME TAXI RANK LEFT TURN INTO UMZINTO OLD MAIN ROAD ALONG LEFT TURN INTO ESPERANZA MAIN ROAD TO UMZINTO ALONG RIGHT INTO UMZINTO MAIN ROAD ALONG RIGHT TURN INTO UMZINTO TAXI RANK OR RIGHT TURN INTO PARK RYNIE OLD MAIN ROAD ALONG SCOTTBURGH HOSPITAL RIGHT TURN INTO SCOTTBURGH HOSPITAL RIGHT TURN INTO SCOTTBURGH TAXI RANK DROP OFF OR ALONG PENNINGTON DROP OFF RENISHAW STATION BACK TO UMZINTO TAXI RANK.			PARK RYNIE OLD MAIN ROAD ALONG
	RETURN JOURNEY ALONG MAIN ROAD UMZINTO LEFT TURN INTO PARK RYNIE ROAD RIGHT TURN INTO N2 FREEWAY ALONG LEFT TURN INTO IFAFA BEACH 84 DROP BACK INTO N2 FREEWAY LEFT TURN INTO UMZUMBE RIGHT TURN ALONG MTWALUME 79 LEFT TURN INTO PORT SHEPSTONE OLD MAIN ROAD ALONG RIGHT TURN INTO MTWALUME TAXI RANK.			
	-OR-			
	RETURN FROM RANK.	UMZINTO TAXI RANK ALONG MAIN ROAD RI	GHT TURN INTO HIBBERDENE OLD MAIN ROA	AD ALONG RIGHT TURNS MTWALUME TAXI
12.7	2206LS22067A10	0047684 - MTWALUME TO PORT SHEPSTONE	1	
	DROP AND PICK	( UP THEN TURN LEFT INTO PORT SHEPSTO I LEFT TURN INTO REYNOLD STREET ALONO	PORT SHEPSTONE AND HIBBERDENE TURN INE OLD MAIN ROAD ALONG RIGHT TURN INT & LEFT TURN INTO NELSON MANDELA AVENU	TO BAISLY STREET RIGHT TURN INTO CONNOR
	-OR-			
			RCH ROAD ALONG LEFT TURN INTO NELSON D INTO FACTORIES DROP AND PICK BACK IN	N MANDELA AVENUE ALONG RIGHT TURN INTO ITO PORT SHEPSTONETAXI RANK.

A.		44000004		0 A 7 F T F
2		transport		GAZETTE
2		Department: Transport		LGKZNG49-2023-MAR
~	ALL AND A	Province of KwaZulu-Natal		REGION: ALL
1)	Application Nur	nber: APP0151706	2)	Gazette Number: LGKZNG49-2023-MAR
3)	Applicant: KR N ID NO. 90012355		4)	Applicant Address: WARD 10
		IWALUME TAXI ASSOCIATION		MARD TO MATHULINI TRIBAL AUTHORITY NYANGWINI AREA HIBBERDENE 4220
5)	Existing Licence ID NO. NOT APP	e Holder: NOT APPLICABLE PLICABLE	6)	Existing Licence Holder Address: NOT APPLICABLE
7)	Type of applicat	tion: NEW OPERATING LICENCE	8)	Operating Licence Number: NOTAVAILABLE
9)	Vehicle Type: M		10)	1 X 15 (SEATED) + 0 (STANDING)
11)	Region: UGU-O	GWINI	- ,	
12.1	22064C21004R1	0049099 - MTWALUME TO DURBAN METRO		
	FROM MTWALUME TAXI RANK, TURTON, ALONG ISIPOFU ROAD UP TO THE N2 ALONG THE N2, INTO M4 (ALBERT LUTHULI FREEWAY), LEFT INTO MOORE ROAD OFF-RAMP, RIGHT INTO WARWICK AVENUE, LEFT INTO ETNA LANE AND PROCEED TO AN APPROVED TAXI RANK AT THE CORNER OF CANONGATE ROAD AND WARWICK AVENUE AND RETURN AS PER 1.1.			
	FROM AN APPROVED TAXI RANK AT THE CORNER OF WARWICK AVENUE AND CAONGATE ROAD, LEFT INTO WARWICK AVENUE, RIGHT INTO ALIC STREET, RIGHT INTO MARKET ROAD, LEFT INTO MOORE ROAD, INTO M4 (ALBERT LUTHULI FREEWAY) ALONG THE M4, INTO THE M2 AND PROCEE AS DESCRIBED IN 1, TO THE MTWALUME TAXI RANK.			
12.2	22064C2100HE0	0049100 - MTWALUME TO PORT SHEPSTONE		
	FROM MTWALUME TAXI RANK, ALONG ISIPOFU ROAD TO OLD MAIN ROAD (PORT SHEPSTONE AND HIBBERDENE) LEFT INTO HIBBERDENE SPAR TAXI RANK (DROP AND PICK UP) LEFT INTO PORT SHEPSTONE OLD MAIN ROAD, TURN RIGHT INTO BAISLY STREET, RIGHT INTO CONNOR STREET, LEFT INTO REYNOLD STREET, LEFT INTO NELSON MANDELA AVENUE, RIGHT INTO PORT SHEPSTONE TAXI RANK.			
	OR ALONG MAIN RO OR	DAD, RIGHT INTO ANGLICAN CHURCH ROAD, LEFT INTO N	NELSON MA	NDELA AVENUE, RIGHT INTO PORT SHEPSTONE TAXI RANK.
	ALONG MARBUR	RGH ROAD INTO INDUSTRIAL AREA, DROP AND PICK AND	RETURN I	NTO PORT SHEPSTONE TAXI RANK ALONG THE SAME ROUTE.
				EN STREET LEFT INTO DURBAN OLD MAIN ROAD TO HIBBERDENE AT TURTON INTO MTWALUME TAXI RANK.
		DFU ROAD TO MABHELENI SHAYA MOYA TAXI RANK, DRC	P AND PIC	K UP, AND RETURN TO MTWALUME TAXI RANK.
		, LEFT INTO CONNOR STREET ALONG RIGHT INTO REYN		GHT INTO PORT SHEPSTONE OLD MAIN ROAD, RIGHT INTO TINTO PORT SHEPSTONE TAXI RANK AND RETURN ALONG SAME
12.3	22064C22063U0	0047688 - 1.7 FROM MTWALUME TAXI RANK TO UMZUMBE	E	
	STORE PICK AN			T TURN MSWILILI D946, ALONG RETURN FROM KWAHLONGWA INTO ETSHENI D950 PICK AND DROP ALONG KWAHLONGWA
	ALONG KWAHLO	O CONNOR STREET ALONG RIGHT TURN TO REYNOLD ST		ONE OLD MAIN ROAD RIGHT TURN INTO BAISLY STREET ALONG NG LEFT TURN TO PORT SHEPSTONE TAXI RANK.
	RETURN JOURN	IEY ROUTES AS ABOVE. ALL LOCAL ROUTES DROP AND PICH	KUPS.	
12.4	22064C22063V0	0047687 - MTWALUME TO HIBBERDENE		
		JME TAXI RANK TO HIBBERDENE LEFT TURN INTO UMZIN /AY ALONG LEFT TURN INTO HIBBERDENE SPAR TAXI RA		AIN ROAD, RIGHT TURN INTO MTWALUME STATION 79 RIGHT TURN
12.5	22064C22066V1	0049101 - MTWALUME TO UMZINTO		
	INTO IFAFA BEA		REEWAY, AI	T INTO MTWALUME STATION, NO 79, LEFT INTO N2 FREEWAY, LEFT LONG N2, LEFT INTO PARK RYNIE AND PROCEED TO UMZINTO
	FROM MTWALU UMZINTO MAIN OR	ROAD AND PROCEED RIGHT INTO UMZINTO TAXI RANK.		EFT INTO ESPERANZA MAIN ROAD TO UMZINTO, RIGHT INTO
	RIGHT INTO PAR PROCEED ALON	NG THE SAME ROUTE TO UMZINTO.	IGH HOSPIT	FAL, RIGHT TURN INTO SCOTTBURGH TAXI RANK, DROP OFF, AND
	INTO N2 FREEW	DAD, R104 FROM UMZINTO, LEFT INTO PARK RYNIE ROAD		TO N2 FREEWAY, LEFT INTO IFAFA BEACH, R84 DROP AND RETURN IDE OF MTWALUME R79 LEFT INTO PORT SHESPTONE OLD MAIN
	FROM UMZINTO TAXI RANK ALONG MAIN ROAD RIGHT TURN INTO HIBBERDENE OLD MAIN RIGHT INTO MTWALUME TAXI RANK.			

		<b>transport</b> Department: Transport Province of KwaZulu-Natal		GAZETTE LGKZNG49-2023-MAR REGION: ALL
12.6	2206LS22066V10	0047685 - MTWALUME TO UMZINTO		
	IFAFA BEACH N		WAY ALONG LEFT TURN INTO PARK RYNIE U	FT TURN INTO N2 FREEWAY LEFT TURN INTO MZINTO 104 ALONG WEST OF PARK RYNIE TO
	-OR-			
	FROM MTWALUME TAXI RANK LEFT TURN INTO UMZINTO OLD MAIN ROAD ALONG LEFT TURN INTO ESPERANZA MAIN ROAD TO UMZINTO ALONG RIGHT INTO UMZINTO MAIN ROAD ALONG RIGHT TURN INTO UMZINTO TAXI RANK OR RIGHT TURN INTO PARK RYNIE OLD MAIN ROAD ALONG SCOTTBURGH HOSPITAL RIGHT TURN INTO SCOTTBURGH HOSPITAL RIGHT TURN INTO SCOTTBURGH TAXI RANK DROP OFF OR ALONG PENNINGTON DROP OFF RENISHAW STATION BACK TO UMZINTO TAXI RANK.			PARK RYNIE OLD MAIN ROAD ALONG
	RETURN JOURNEY ALONG MAIN ROAD UMZINTO LEFT TURN INTO PARK RYNIE ROAD RIGHT TURN INTO N2 FREEWAY ALONG LEFT TURN INTO IFAFA BEACH 84 DROP BACK INTO N2 FREEWAY LEFT TURN INTO UMZUMBE RIGHT TURN ALONG MTWALUME 79 LEFT TURN INTO PORT SHEPSTONE OLD MAIN ROAD ALONG RIGHT TURN INTO MTWALUME TAXI RANK.			
	-OR-			
	RETURN FROM RANK.	UMZINTO TAXI RANK ALONG MAIN ROAD RI	GHT TURN INTO HIBBERDENE OLD MAIN ROA	AD ALONG RIGHT TURNS MTWALUME TAXI
12.7	2206LS22067A10	0047684 - MTWALUME TO PORT SHEPSTONE	1	
	DROP AND PICK	( UP THEN TURN LEFT INTO PORT SHEPSTO I LEFT TURN INTO REYNOLD STREET ALONO	PORT SHEPSTONE AND HIBBERDENE TURN INE OLD MAIN ROAD ALONG RIGHT TURN INT & LEFT TURN INTO NELSON MANDELA AVENU	TO BAISLY STREET RIGHT TURN INTO CONNOR
	-OR-			
			RCH ROAD ALONG LEFT TURN INTO NELSON D INTO FACTORIES DROP AND PICK BACK IN	N MANDELA AVENUE ALONG RIGHT TURN INTO ITO PORT SHEPSTONETAXI RANK.

		transport		GAZETTE	
2		Department:			
		Transport		REGION: ALL	
	ANALISANE SAME	Province of KwaZulu-Natal		REGION. ALL	
1)		nber: APP0151708	2)	Gazette Number: LGKZNG49-2023-MAR	
3)	Applicant: KR N ID NO. 9001235		4)	Applicant Address: WARD 10	
	Association: M	TWALUME TAXI ASSOCIATION		MATHULINI TRIBAL AUTHORITY NYANGWINI AREA	
				HIBBERDENE 4220	
5)		e Holder: NOT APPLICABLE	6)	Existing Licence Holder Address:	
	ID NO. NOT APP			NOT APPLICABLE	
7)	Type of application	tion: NEW OPERATING LICENCE	8)	Operating Licence Number: NOTAVAILABLE	
9)	Vehicle Type: N	IINIBUS	10)	1 X 15 (SEATED) + 0 (STANDING)	
11)	Region: UGU-O	GWINI			
12.1		0049099 - MTWALUME TO DURBAN METRO			
	FROM MTWALUME TAXI RANK, TURTON, ALONG ISIPOFU ROAD UP TO THE N2 ALONG THE N2, INTO M4 (ALBERT LUTHULI FREEWAY), LEFT INTO MOORE ROAD OFF-RAMP, RIGHT INTO WARWICK AVENUE, LEFT INTO ETNA LANE AND PROCEED TO AN APPROVED TAXI RANK AT THE CORNER OF				
	CANONGATE ROAD AND WARWICK AVENUE AND RETURN AS PER 1.1.				
	STREET, RIGHT	INTO MARKET ROAD, LEFT INTO MOORE ROAD, INTO	MUE AND CAOF M4 (ALBERT L	NGATE ROAD, LEFT INTO WARWICK AVENUE, RIGHT INTO ALICE UTHULI FREEWAY) ALONG THE M4, INTO THE M2 AND PROCEED	
12.2	AS DESCRIBED IN 1, TO THE MTWALUME TAXI RANK. 22064C2100HE00049100 - MTWALUME TO PORT SHEPSTONE				
				EPSTONE AND HIBBERDENE) LEFT INTO HIBBERDENE SPAR TAXI	
	INTO REYNOLD	ND PICK UP) LEFT INTO PORT SHEPSTONE OLD MAIN F STREET, LEFT INTO NELSON MANDELA AVENUE, RIGH		IGHT INTO BAISLY STREET, RIGHT INTO CONNOR STREET, LEFT SHEPSTONE TAXI RANK.	
		DAD, RIGHT INTO ANGLICAN CHURCH ROAD, LEFT INTO	O NELSON MA	NDELA AVENUE, RIGHT INTO PORT SHEPSTONE TAXI RANK.	
	OR ALONG MARBUI	RGH ROAD INTO INDUSTRIAL AREA, DROP AND PICK A	ND RETURN IN	ITO PORT SHEPSTONE TAXI RANK ALONG THE SAME ROUTE.	
				EN STREET LEFT INTO DURBAN OLD MAIN ROAD TO HIBBERDENE AT TURTON INTO MTWALUME TAXI RANK.	
		OFU ROAD TO MABHELENI SHAYA MOYA TAXI RANK, D	ROP AND PICH	K UP, AND RETURN TO MTWALUME TAXI RANK.	
	ROUTE INTO RE		YNOLD STREE	T INTO PORT SHEPSTONE TAXI RANK AND RETURN ALONG SAME	
12.3		0047688 - 1.7 FROM MTWALUME TAXI RANK TO UMZUN			
	STORE PICK AN TRIBAL AUTHOR	J ROAD P73 ALONG LEFT TURN INTO PEAKSTONE D895 ID DROP BACK TO MORRISONS CLINIC TAXI RANK D94 RITY TO HIBBERDENE.	5, ALONG LEFT 9 LEFT TURN I	TURN MSWILILI D946, ALONG RETURN FROM KWAHLONGWA NTO ETSHENI D950 PICK AND DROP ALONG KWAHLONGWA	
		ONGWA TRIBAL AUTHORITY ROAD RIGHT TURN INTO F O CONNOR STREET ALONG RIGHT TURN TO REYNOLD		ONE OLD MAIN ROAD RIGHT TURN INTO BAISLY STREET ALONG NG LEFT TURN TO PORT SHEPSTONE TAXI RANK.	
	RETURN JOURN	NEY ROUTES AS ABOVE. ALL LOCAL ROUTES DROP AND P			
12.4		0047687 - MTWALUME TO HIBBERDENE	ICK UP3.		
		UME TAXI RANK TO HIBBERDENE LEFT TURN INTO UM IAY ALONG LEFT TURN INTO HIBBERDENE SPAR TAXI		IN ROAD, RIGHT TURN INTO MTWALUME STATION 79 RIGHT TURN	
12.5	22064C22066V1	0049101 - MTWALUME TO UMZINTO			
	INTO IFAFA BEA		FREEWAY, AL	TINTO MTWALUME STATION, NO 79, LEFT INTO N2 FREEWAY, LEFT ONG N2, LEFT INTO PARK RYNIE AND PROCEED TO UMZINTO	
	FROM MTWALU	ME TAXI RANK LEFT INTO AND ALONG UMZINTO OLD N ROAD AND PROCEED RIGHT INTO UMZINTO TAXI RAN		FT INTO ESPERANZA MAIN ROAD TO UMZINTO, RIGHT INTO	
	RIGHT INTO PAI PROCEED ALON	NG THE SAME ROUTE TO UMZINTO.	URGH HOSPIT	AL, RIGHT TURN INTO SCOTTBURGH TAXI RANK, DROP OFF, AND	
	INTO N2 FREEW	DAD, R104 FROM UMZINTO, LEFT INTO PARK RYNIE RC		O N2 FREEWAY, LEFT INTO IFAFA BEACH, R84 DROP AND RETURN DE OF MTWALUME R79 LEFT INTO PORT SHESPTONE OLD MAIN	
		TAXI RANK ALONG MAIN ROAD RIGHT TURN INTO HIB	BERDENE OL	D MAIN RIGHT INTO MTWALUME TAXI RANK.	

		<b>transport</b> Department: Transport Province of KwaZulu-Natal		GAZETTE LGKZNG49-2023-MAR REGION: ALL
12.6	2206LS22066V10	0047685 - MTWALUME TO UMZINTO		
	IFAFA BEACH N		WAY ALONG LEFT TURN INTO PARK RYNIE U	FT TURN INTO N2 FREEWAY LEFT TURN INTO MZINTO 104 ALONG WEST OF PARK RYNIE TO
	-OR-			
	FROM MTWALUME TAXI RANK LEFT TURN INTO UMZINTO OLD MAIN ROAD ALONG LEFT TURN INTO ESPERANZA MAIN ROAD TO UMZINTO ALONG RIGHT INTO UMZINTO MAIN ROAD ALONG RIGHT TURN INTO UMZINTO TAXI RANK OR RIGHT TURN INTO PARK RYNIE OLD MAIN ROAD ALONG SCOTTBURGH HOSPITAL RIGHT TURN INTO SCOTTBURGH HOSPITAL RIGHT TURN INTO SCOTTBURGH TAXI RANK DROP OFF OR ALONG PENNINGTON DROP OFF RENISHAW STATION BACK TO UMZINTO TAXI RANK.			PARK RYNIE OLD MAIN ROAD ALONG
	RETURN JOURNEY ALONG MAIN ROAD UMZINTO LEFT TURN INTO PARK RYNIE ROAD RIGHT TURN INTO N2 FREEWAY ALONG LEFT TURN INTO IFAFA BEACH 84 DROP BACK INTO N2 FREEWAY LEFT TURN INTO UMZUMBE RIGHT TURN ALONG MTWALUME 79 LEFT TURN INTO PORT SHEPSTONE OLD MAIN ROAD ALONG RIGHT TURN INTO MTWALUME TAXI RANK.			
	-OR-			
	RETURN FROM RANK.	UMZINTO TAXI RANK ALONG MAIN ROAD RI	GHT TURN INTO HIBBERDENE OLD MAIN ROA	AD ALONG RIGHT TURNS MTWALUME TAXI
12.7	2206LS22067A10	0047684 - MTWALUME TO PORT SHEPSTONE	1	
	DROP AND PICK	( UP THEN TURN LEFT INTO PORT SHEPSTO I LEFT TURN INTO REYNOLD STREET ALONO	PORT SHEPSTONE AND HIBBERDENE TURN INE OLD MAIN ROAD ALONG RIGHT TURN INT & LEFT TURN INTO NELSON MANDELA AVENU	TO BAISLY STREET RIGHT TURN INTO CONNOR
	-OR-			
			RCH ROAD ALONG LEFT TURN INTO NELSON D INTO FACTORIES DROP AND PICK BACK IN	N MANDELA AVENUE ALONG RIGHT TURN INTO ITO PORT SHEPSTONETAXI RANK.

		transport		GAZETTE
Z		Transport Province of KwaZulu-Natal		REGION: ALL
1)	Application Nur	nber: APP0151709	2)	Gazette Number: LGKZNG49-2023-MAR
3)	Applicant: KR N ID NO. 9001235	IGCOBO	2) 4)	Applicant Address: WARD 10 MATHULINI TRIBAL AUTHORITY NYANGWINI AREA HIBBERDENE 4220
5)	Existing Licenc ID NO. NOT APP	e Holder: NOT APPLICABLE PLICABLE	6)	Existing Licence Holder Address: NOT APPLICABLE
7)	Type of application	tion: NEW OPERATING LICENCE	8)	Operating Licence Number: NOTAVAILABLE
9) 11)	Vehicle Type: M Region: UGU-O		10)	1 X 15 (SEATED) + 0 (STANDING)
12.1	- <u>-</u>	0049099 - MTWALUME TO DURBAN METRO	0	
	FROM MTWALU MOORE ROAD (	ME TAXI RANK, TURTON, ALONG ISIPOFU ROAD UP TO	ETNA LANE A	IG THE N2, INTO M4 (ALBERT LUTHULI FREEWAY), LEFT INTO ND PROCEED TO AN APPROVED TAXI RANK AT THE CORNER OF
	STREET, RIGHT AS DESCRIBED	INTO MARKET ROAD, LEFT INTO MOORE ROAD, INTO IN 1, TO THE MTWALUME TAXI RANK.		NGATE ROAD, LEFT INTO WARWICK AVENUE, RIGHT INTO ALICE UTHULI FREEWAY) ALONG THE M4, INTO THE M2 AND PROCEED
12.2	22064C2100HE0	0049100 - MTWALUME TO PORT SHEPSTONE		
	RANK (DROP AN		ROAD, TURN R	IEPSTONE AND HIBBERDENE) LEFT INTO HIBBERDENE SPAR TAXI IGHT INTO BAISLY STREET, RIGHT INTO CONNOR STREET, LEFT SHEPSTONE TAXI RANK.
		DAD, RIGHT INTO ANGLICAN CHURCH ROAD, LEFT INT	O NELSON MA	NDELA AVENUE, RIGHT INTO PORT SHEPSTONE TAXI RANK.
		RGH ROAD INTO INDUSTRIAL AREA, DROP AND PICK A	ND RETURN IN	NTO PORT SHEPSTONE TAXI RANK ALONG THE SAME ROUTE.
				EN STREET LEFT INTO DURBAN OLD MAIN ROAD TO HIBBERDENE AT TURTON INTO MTWALUME TAXI RANK.
		OFU ROAD TO MABHELENI SHAYA MOYA TAXI RANK, D	ROP AND PICH	KUP, AND RETURN TO MTWALUME TAXI RANK.
	FROM MTWALU	, LEFT INTO CONNOR STREET ALONG RIGHT INTO RE		GHT INTO PORT SHEPSTONE OLD MAIN ROAD, RIGHT INTO T INTO PORT SHEPSTONE TAXI RANK AND RETURN ALONG SAME
12.3	22064C22063U0	0047688 - 1.7 FROM MTWALUME TAXI RANK TO UMZUN	<b>/</b> BE	
	STORE PICK AN			TURN MSWILILI D946, ALONG RETURN FROM KWAHLONGWA NTO ETSHENI D950 PICK AND DROP ALONG KWAHLONGWA
	ALONG KWAHLO	O CONNOR STREET ALONG RIGHT TURN TO REYNOLD		ONE OLD MAIN ROAD RIGHT TURN INTO BAISLY STREET ALONG NG LEFT TURN TO PORT SHEPSTONE TAXI RANK.
	RETURN JOURN	NEY ROUTES AS ABOVE. ALL LOCAL ROUTES DROP AND F	PICK UPS.	
12.4	22064C22063V0	0047687 - MTWALUME TO HIBBERDENE		
		JME TAXI RANK TO HIBBERDENE LEFT TURN INTO UM /AY ALONG LEFT TURN INTO HIBBERDENE SPAR TAXI		IN ROAD, RIGHT TURN INTO MTWALUME STATION 79 RIGHT TURN
12.5	22064C22066V1	0049101 - MTWALUME TO UMZINTO		
	INTO IFAFA BEA		FREEWAY, AL	TINTO MTWALUME STATION, NO 79, LEFT INTO N2 FREEWAY, LEFT ONG N2, LEFT INTO PARK RYNIE AND PROCEED TO UMZINTO
	UMZINTO MAIN OR	ROAD AND PROCEED RIGHT INTO UMZINTO TAXI RAN	K.	FT INTO ESPERANZA MAIN ROAD TO UMZINTO, RIGHT INTO
	PROCEED ALON	NG THE SAME ROUTE TO UMZINTO.	BURGH HOSPIT	AL, RIGHT TURN INTO SCOTTBURGH TAXI RANK, DROP OFF, AND
	INTO N2 FREEW	DAD, R104 FROM UMZINTO, LEFT INTO PARK RYNIE RO		O N2 FREEWAY, LEFT INTO IFAFA BEACH, R84 DROP AND RETURN DE OF MTWALUME R79 LEFT INTO PORT SHESPTONE OLD MAIN
		TAXI RANK ALONG MAIN ROAD RIGHT TURN INTO HIE	BERDENE OLI	D MAIN RIGHT INTO MTWALUME TAXI RANK.

		<b>transport</b> Department: Transport Province of KwaZulu-Natal		GAZETTE LGKZNG49-2023-MAR REGION: ALL
12.6	2206LS22066V10	0047685 - MTWALUME TO UMZINTO		
	IFAFA BEACH N		WAY ALONG LEFT TURN INTO PARK RYNIE U	ET TURN INTO N2 FREEWAY LEFT TURN INTO IMZINTO 104 ALONG WEST OF PARK RYNIE TO
	-OR-			
	FROM MTWALUME TAXI RANK LEFT TURN INTO UMZINTO OLD MAIN ROAD ALONG LEFT TURN INTO ESPERANZA MAIN ROAD TO UMZINTO ALONG RIGHT INTO UMZINTO MAIN ROAD ALONG RIGHT TURN INTO UMZINTO TAXI RANK OR RIGHT TURN INTO PARK RYNIE OLD MAIN ROAD ALONG SCOTTBURGH HOSPITAL RIGHT TURN INTO SCOTTBURGH HOSPITAL RIGHT TURN INTO SCOTTBURGH TAXI RANK DROP OFF OR ALONG PENNINGTON DROP OFF RENISHAW STATION BACK TO UMZINTO TAXI RANK.			
	RETURN JOURNEY ALONG MAIN ROAD UMZINTO LEFT TURN INTO PARK RYNIE ROAD RIGHT TURN INTO N2 FREEWAY ALONG LEFT TURN INTO IFAFA BEACH 84 DROP BACK INTO N2 FREEWAY LEFT TURN INTO UMZUMBE RIGHT TURN ALONG MTWALUME 79 LEFT TURN INTO PORT SHEPSTONE OLD MAIN ROAD ALONG RIGHT TURN INTO MTWALUME TAXI RANK.			
	-OR-			
	RETURN FROM RANK.	UMZINTO TAXI RANK ALONG MAIN ROAD RI	GHT TURN INTO HIBBERDENE OLD MAIN RO	AD ALONG RIGHT TURNS MTWALUME TAXI
12.7	2206LS22067A10	0047684 - MTWALUME TO PORT SHEPSTONE	Ξ	
	DROP AND PICK	UP THEN TURN LEFT INTO PORT SHEPSTO	PORT SHEPSTONE AND HIBBERDENE TURN INE OLD MAIN ROAD ALONG RIGHT TURN IN & LEFT TURN INTO NELSON MANDELA AVEN	TO BAISLY STREET RIGHT TURN INTO CONNOR
	-OR-			
			RCH ROAD ALONG LEFT TURN INTO NELSO D INTO FACTORIES DROP AND PICK BACK IN	N MANDELA AVENUE ALONG RIGHT TURN INTO NTO PORT SHEPSTONETAXI RANK.

		transport		GAZETTE	
2		Department:		LGKZNG49-2023-MAR	
		Transport		REGION: ALL	
	ANALKANE SAME	Province of KwaZulu-Natal		REGION. ALL	
1)	Application Nur	nber: APP0151711	2)	Gazette Number: LGKZNG49-2023-MAR	
3)	Applicant: KR N ID NO. 9001235		4)	Applicant Address: WARD 10	
		TWALUME TAXI ASSOCIATION		MATHULINI TRIBAL AUTHORITY NYANGWINI AREA HIBBERDENE 4220	
5)	Existing Licenc ID NO. NOT APP	e Holder: NOT APPLICABLE PLICABLE	6)	Existing Licence Holder Address: NOT APPLICABLE	
7)	Type of applica	tion: NEW OPERATING LICENCE	8)	Operating Licence Number: NOTAVAILABLE	
9)	Vehicle Type: N		10)	1 X 15 (SEATED) + 0 (STANDING)	
11)	Region: UGU-O				
12.1		0049099 - MTWALUME TO DURBAN METRO			
	FROM MTWALUME TAXI RANK, TURTON, ALONG ISIPOFU ROAD UP TO THE N2 ALONG THE N2, INTO M4 (ALBERT LUTHULI FREEWAY), LEFT INTO MOORE ROAD OFF-RAMP, RIGHT INTO WARWICK AVENUE, LEFT INTO ETNA LANE AND PROCEED TO AN APPROVED TAXI RANK AT THE CORNER OF CANONGATE ROAD AND WARWICK AVENUE AND RETURN AS PER 1.1.				
	STREET, RIGHT AS DESCRIBED	INTO MARKET ROAD, LEFT INTO MOORE ROAD, INTO IN 1, TO THE MTWALUME TAXI RANK.		NGATE ROAD, LEFT INTO WARWICK AVENUE, RIGHT INTO ALICE UTHULI FREEWAY) ALONG THE M4, INTO THE M2 AND PROCEED	
12.2		0049100 - MTWALUME TO PORT SHEPSTONE			
	RANK (DROP AN		I ROAD, TURN R	IEPSTONE AND HIBBERDENE) LEFT INTO HIBBERDENE SPAR TAXI IGHT INTO BAISLY STREET, RIGHT INTO CONNOR STREET, LEFT SHEPSTONE TAXI RANK.	
		DAD, RIGHT INTO ANGLICAN CHURCH ROAD, LEFT IN	TO NELSON MA	NDELA AVENUE, RIGHT INTO PORT SHEPSTONE TAXI RANK.	
		RGH ROAD INTO INDUSTRIAL AREA, DROP AND PICK	AND RETURN IN	ITO PORT SHEPSTONE TAXI RANK ALONG THE SAME ROUTE.	
	AND INTO ISIPC			EN STREET LEFT INTO DURBAN OLD MAIN ROAD TO HIBBERDENE AT TURTON INTO MTWALUME TAXI RANK.	
		DFU ROAD TO MABHELENI SHAYA MOYA TAXI RANK,	DROP AND PICK	( UP, AND RETURN TO MTWALUME TAXI RANK.	
		, LEFT INTO CONNOR STREET ALONG RIGHT INTO R		GHT INTO PORT SHEPSTONE OLD MAIN ROAD, RIGHT INTO T INTO PORT SHEPSTONE TAXI RANK AND RETURN ALONG SAME	
12.3	22064C22063U0	0047688 - 1.7 FROM MTWALUME TAXI RANK TO UMZU	JMBE		
	STORE PICK AN			TURN MSWILILI D946, ALONG RETURN FROM KWAHLONGWA NTO ETSHENI D950 PICK AND DROP ALONG KWAHLONGWA	
	ALONG KWAHLO	O CONNOR STREET ALONG RIGHT TURN TO REYNOL		ONE OLD MAIN ROAD RIGHT TURN INTO BAISLY STREET ALONG NG LEFT TURN TO PORT SHEPSTONE TAXI RANK.	
	RETURN JOURN	IEY ROUTES AS ABOVE. ALL LOCAL ROUTES DROP AND	PICK UPS.		
12.4	22064C22063V0	0047687 - MTWALUME TO HIBBERDENE			
		JME TAXI RANK TO HIBBERDENE LEFT TURN INTO UI /AY ALONG LEFT TURN INTO HIBBERDENE SPAR TAX		IN ROAD, RIGHT TURN INTO MTWALUME STATION 79 RIGHT TURN	
12.5	22064C22066V1	0049101 - MTWALUME TO UMZINTO			
	INTO IFAFA BEA		2 FREEWAY, AL	INTO MTWALUME STATION, NO 79, LEFT INTO N2 FREEWAY, LEFT ONG N2, LEFT INTO PARK RYNIE AND PROCEED TO UMZINTO	
	FROM MTWALU UMZINTO MAIN OR	ROAD AND PROCEED RIGHT INTO UMZINTO TAXI RA	NK.	FT INTO ESPERANZA MAIN ROAD TO UMZINTO, RIGHT INTO	
	PROCEED ALON	NG THE SAME ROUTE TO UMZINTO.	BURGH HOSPIT	AL, RIGHT TURN INTO SCOTTBURGH TAXI RANK, DROP OFF, AND	
	INTO N2 FREEW	DAD, R104 FROM UMZINTO, LEFT INTO PARK RYNIE F		O N2 FREEWAY, LEFT INTO IFAFA BEACH, R84 DROP AND RETURN DE OF MTWALUME R79 LEFT INTO PORT SHESPTONE OLD MAIN	
		TAXI RANK ALONG MAIN ROAD RIGHT TURN INTO H	IBBERDENE OLI	D MAIN RIGHT INTO MTWALUME TAXI RANK.	

		<b>transport</b> Department: Transport Province of KwaZulu-Natal		GAZETTE LGKZNG49-2023-MAR REGION: ALL
12.6	2206LS22066V10	0047685 - MTWALUME TO UMZINTO		
	IFAFA BEACH N		WAY ALONG LEFT TURN INTO PARK RYNIE U	ET TURN INTO N2 FREEWAY LEFT TURN INTO IMZINTO 104 ALONG WEST OF PARK RYNIE TO
	-OR-			
	FROM MTWALUME TAXI RANK LEFT TURN INTO UMZINTO OLD MAIN ROAD ALONG LEFT TURN INTO ESPERANZA MAIN ROAD TO UMZINTO ALONG RIGHT INTO UMZINTO MAIN ROAD ALONG RIGHT TURN INTO UMZINTO TAXI RANK OR RIGHT TURN INTO PARK RYNIE OLD MAIN ROAD ALONG SCOTTBURGH HOSPITAL RIGHT TURN INTO SCOTTBURGH HOSPITAL RIGHT TURN INTO SCOTTBURGH TAXI RANK DROP OFF OR ALONG PENNINGTON DROP OFF RENISHAW STATION BACK TO UMZINTO TAXI RANK.			
	RETURN JOURNEY ALONG MAIN ROAD UMZINTO LEFT TURN INTO PARK RYNIE ROAD RIGHT TURN INTO N2 FREEWAY ALONG LEFT TURN INTO IFAFA BEACH 84 DROP BACK INTO N2 FREEWAY LEFT TURN INTO UMZUMBE RIGHT TURN ALONG MTWALUME 79 LEFT TURN INTO PORT SHEPSTONE OLD MAIN ROAD ALONG RIGHT TURN INTO MTWALUME TAXI RANK.			
	-OR-			
	RETURN FROM RANK.	UMZINTO TAXI RANK ALONG MAIN ROAD RI	GHT TURN INTO HIBBERDENE OLD MAIN RO	AD ALONG RIGHT TURNS MTWALUME TAXI
12.7	2206LS22067A10	0047684 - MTWALUME TO PORT SHEPSTONE	Ξ	
	DROP AND PICK	UP THEN TURN LEFT INTO PORT SHEPSTO	PORT SHEPSTONE AND HIBBERDENE TURN INE OLD MAIN ROAD ALONG RIGHT TURN IN & LEFT TURN INTO NELSON MANDELA AVEN	TO BAISLY STREET RIGHT TURN INTO CONNOR
	-OR-			
			RCH ROAD ALONG LEFT TURN INTO NELSO D INTO FACTORIES DROP AND PICK BACK IN	N MANDELA AVENUE ALONG RIGHT TURN INTO NTO PORT SHEPSTONETAXI RANK.

		transport Department:		GAZETTE LGKZNG49-2023-MAR		
4		Transport Province of KwaZulu-Natal		REGION: ALL		
1) 3)	Applicant: SP D ID NO. 85091754		2) 4)	Gazette Number: LGKZNG49-2023-MAR Applicant Address: P.O BOX12482 MURCHISON		
5)	Existing Licence ID NO. NOT APP	e Holder: NOT APPLICABLE PLICABLE	6)	4250 Existing Licence Holder Address: NOT APPLICABLE		
7) 9)	Type of applicat Vehicle Type: M Region: UGU-O		8) 10)	<b>Operating Licence Number:</b> NOTAVAILABLE 1 X 15 (SEATED) + 0 (STANDING)		
11) 12.1		0051981 - PORT SHEPSTONE TO MBOTSHE				
	FROM PORT SH			INTO PORT SHEPSTONE OLD MAIN ROAD CR 107 AND PROCEED E.		
12.2	FROM PORT SH			TINTO PORT SHEPSTONE OLD MAIN ROAD CR 107 PROCEED NKA. OFF LOAD, LOAD AND RETURN ALONG FORWARD ROUTE IN		
12.3						
12.4	FROM MURCHIS			EFT INTO P262 ORIBI FLATS PICK AND DROP PROCEED TO IDWALA		
12.5	MILLS AND RETURN AND TURN LEFT INTO MAIN HARDING ROAD PROCEED TO MARBURG TURN LEFT TO NELSON MANDELA DRIVE.         KZPRERC2717160 - MURCHISON (MADAKANE) TO PORT SHEPSTONE         FROM MURCHISON TAXI RANK TURN RIGHT INTO MAIN HARDING ROAD THEN LEFT INTO D1098 INTO MADAKANE AREA PICK AND DROP ALONG THE         WAY AND RETURN BACK INTO HARDING MAIN ROAD TURN RIGHT PROCEED INTO MARBURG PICK AND DROP. TURN LEFT INTO NELSON MANDELA         DRIVE PICK AND DROP ALONG THE WAY TURN RIGHT INTO RYDER STREET ANOTHER RIGHT INTO DENNIS SHEPSTONE ROAD LEFT INTO CORNER         STREET PROCEED AND TURN RIGHT INTO BAZLEY CROSS R102 AND TURN LEFT INTO SINCLAIR ROAD PICK AND DROP INTO ORIBI PLAZA THEN         PROCEED INTO AIKEN STREET TURN LEFT ON NELSON MANDELA DRIVE THEN RIGHT IN RYDER STREET PROCEED INTO PORT SHEPSTONE TAXI					
12.6	RANK AND RETURN BACK USING THE SAME ROUTES AS DESCRIBED.         KZPRERC2717209 - MURCHISON (JESUS) TO PORT SHEPSTONE         FROM MURCHISON TAXI RANK TURN LEFT INTO MAIN HARDING ROAD AND TURN LEFT INTO KWANGWABE PROCEEDING INTO JESUS LOCATION PICK         AND DROP INTO SASTI ROAD AND TURN LEFT INTO DAIRY ROAD CROSS P464 INTO PROTEA ROAD THEN TURN LEFT INTO NELSON MANDELA DRIVE         PICK AND DROP ALONG THE WAY TURN RIGHT INTO RYDER STREET ANOTHER RIGHT INTO DENNIS SHEPSTONE ROAD AND LEFT INTO CORNER         STREET PROCEED AND TURN RIGHT INTO BAZLEY CROSS R102 AND TURN LEFT INTO SINCLAIR ROAD PICK AND DROP INTO ORIBI PLAZA THEN         PROCEED INTO AKEN STREET TON RLESON MANDELA DRIVE THEN RIGHT INTO RYDER STREET PROCEED INTO PORT SHEPSTONE TAXI         RANK AND RETURN BACK USING THE SAME ROUTES AS DESCRIBED.					
12.7						
12.8	KZPRERC27173	07 - MURCHISON TO IZINGOLWENI				
12.9	INTO IZINGOLW			ONG MAIN HARDING ROAD DROP ALONG THE WAY TURN LEFT NO PASSENGER USING THE SAME ROUTES AS DESCRIBED.		
	MASHEMBENI, C MANDELA DRIVI INTO CORNER S PLAZA THEN PF	GANYAZA, NDUNENI, NOBAMBA, JOJI, ABC, NGWABE, NY E PICK AND DROP ALONG THE WAY TURN RIGHT INTO R STREET PROCEED AND TURN RIGHT INTO BAZLEY CROS IOCEED INTO AIKEN STREET TURN LEFT ON NELSON M/ JRN BACK USING THE SAME ROUTES AS DESCRIBED	ENYEZI, ME YDER STRE SS R102 AND	ROP MAVESHE, CROSS ROADS, NKONKA, KWASTHOLE, KING, RLEWOOD, MARBURG PROCEED ALONG TURN LEFT INTO NELSON ET ANOTHER RIGHT INTO DENNIS SHEPSTONE ROAD AND LEFT ) TURN LEFT INTO SINCLAIR ROAD PICK AND DROP INTO ORIBI VE THEN RIGHT INTO RYDER STREET PORT SHEPSTONE TAXI		
12.10	FROM MURCHIS PROCEED INTO PROCEED INTO STREET ANOTH AND TURN LEFT	ILLOVO MILLS AND TURN LEFT INTO PELICAN ROAD AN REYNOLDS STREET AND TURN RIGHT INTO NELSON M. ER RIGHT INTO DENNIS SHEPSTONE ROAD AND LEFT IN INTO SINCLAIR ROAD PICK AND DROP INTO ORIBI PLAZ	D TURN RIG ANDELA DRI NTO CORNE ZA THEN PR	RBURG PICK AND DROP TURN LEFT INTO LEFT INTO P464 HT INTO ALBERSVILLE ROAD AND LEFT INTO MEMORIAL ROAD VE PICK AND DROP ALONG THE WAY TURN RIGHT INTO RYDER R STREET PROCEED AND TURN RIGHT INTO BAZLEY CROSS R102 OCEED INTO AIKEN STREET TURN LEFT INTO -NELSON MANDELA BANK AND RETURN BACK USING THE SAME ROUTES AS		



## transport

Department: Transport **Province of KwaZulu-Natal** 

GAZETTE LGKZNG49-2023-MAR

**REGION: ALL** 

12.11 KZPRERC2717454 - MURCHISON (MKHOLOMBE) TO PORT SHEPSTONE

FROM MURCHISON TAXI RANK TURN LEFT INTO MAIN HARDING ROAD AND TURN LEFT INTO MKHOLOMBE RETURN BACK INTO CROSS MAIN HARDING ROAD INTO PALM ROAD (MERLEWOOD) AND TURN RIGHT (UNKNOWN ROAD) BACK INTO MAIN HARDING ROAD PROCEED TO PASS MARBURG AND TURN LEFT INTO NELSON MANDELA DRIVE PICK AND DROP ALONG THE WAY TURN RIGHT INTO RYDER STREET ANOTHER RIGHT INTO DENNIS SHEPSTONE ROAD AND LEFT INTO CORNER STREET PROCEED AND TURN RIGHT INTO BAZLEY CROSS R102 AND TURN LEFT INTO SINCLAIR ROAD PICK AND DROP INTO ORIBI PLAZA THEN PROCEED INTO AIKEN STREET TURN LEFT ON NELSON MANDELA DRIVE THEN RIGHT INTO RYDER STREET PROCEED INTO PORT SHEPSTONE TAXI RANK AND RETURN BACK USING THE SAME ROUTES AS DESCRIBED.

		<b>transport</b> Department: Transport Province of KwaZulu-Natal		GAZETTE LGKZNG49-2023-MAR REGION: ALL
1)	Application Nun	nber: APP0151714	2)	Gazette Number: LGKZNG49-2023-MAR
3)	Applicant: NA B ID NO. 6111040 Association: KC		4)	Applicant Address: 124 STRACHAN STREET KOKSTAD
				4700
5)	Existing Licence ID NO. NOT APP	e Holder: NOT APPLICABLE PLICABLE	6)	Existing Licence Holder Address: NOT APPLICABLE
7)	Type of applicat	ion: NEW OPERATING LICENCE	8)	Operating Licence Number: LGKZN0503000221
9)	Vehicle Type: M	INIBUS	10)	1 X 9 (SEATED) + 0 (STANDING)
11)	Region: HARRY	GWALA		
12.1	FROM KOKSTAD TAXI RANK DOWER STREET JOIN MAIN STREET JOIN R56 PASS THE MAXIMUM PRISION TO GOGELA TAXI RANK AND ON RETURN SAME ROUTE TO KOKSTAD. FROM KOKSTAD TAXI RANK DOWER STREET JOIN MAIN STREET TO HOPE STREET TO R56 TO PAKKIES TAXI RANK AND ON RETURN SAME ROUTE TO KOKSTAD.KOKSTAD - NTSIKENI. FROM KOKSTAD TAXI RANK DOWER STREET JOIN HOPE STREET TO R56 TO NTSIKENI TAXI RANK AND RETURN ALONG THE SAME ROUTE TO			
12.2	KOKSTAD.         2       22024E22024E00052956 - KOKSTAD TO FRANKLIN         FROM (KOKSTAD TAXI RANK) DOWER STREET ALONG MAIN STREET, HOPE STREET, JOIN R56 TO PAKADE STATION, JOIN R61 TO FORT DONALD AND         RETURN ALONG THE SAME ROUTE TO KOKSTAD. FROM KOKSTAD TAXI RANK DOWER STREET, JOIN MAIN STREET, JOIN R394 TO FRANKLIN R617         AND BACK ON THE SAME ROUTE TO KOKSTAD.			
12.3		0052958 - KOKSTAD TO PAKKIES D TAXI RANK DOWER STREET JOIN MAIN STREET TO	HOPE STREET	TO R56 TO PAKKIES TAXI RANK AND ON RETURN SAME ROUTE TO
12.4	22024E22024E00	0052960 - KOKSTAD TO NTSIKENI.		
	FROM KOKSTAL	TAXI RANK DOWER STREET JOIN HOPE STREET TO	R56 TO NTSIKE	ENI TAXI RANK RETURN ALONG THE SAME ROUTE TO KOKSTAD.

		<b>transport</b> Department: Transport Province of KwaZulu-Natal		GAZETTE LGKZNG49-2023-MAR REGION: ALL
1)	Application Nur	nber: APP0151719	2)	Gazette Number: LGKZNG49-2023-MAR
3)	Applicant: AS N ID NO. 87070759 Association: NC	995086	4)	Applicant Address: 1083 ZWANE STREET DUNDEE 3000
5)	Existing Licence ID NO. NOT APP	e Holder: NOT APPLICABLE LICABLE	6)	Existing Licence Holder Address: NOT APPLICABLE
7)	Type of applicat	ion: NEW OPERATING LICENCE	8)	Operating Licence Number: NOTAVAILABLE
9)	Vehicle Type: O	THER	10)	1 X 0 (SEATED)
11)	Region: UTHUK	ELA		
12.1	NO. 1083 ZWANE FROM HOUSE N KIDS AND MOVE STREET AND PI DLAMINI STREE AS I MOVE TO F ONE CHILD THE	FORWARD TO DROP THREE KIDS AT GLENCOE PRIM/ CK UP TWO CHILDREN AND DROP THREE KIDS AT BAT T I PICK UP ONE CHILD FROM THERE I JOIN THE MAIN	IG UP TWO KII ARY SCHOOL TLEFIELDS PI ROAD AT MIY ONE CHILD A BERG PRIMAF	

		<b>transport</b> Department: Transport Province of KwaZulu-Natal		GAZETTE LGKZNG49-2023-MAR REGION: ALL
1)	Application Nun	nber: APP0151716	2)	Gazette Number: LGKZNG49-2023-MAR
3)	Applicant: FW Z ID NO. 90042157 Association: NC	737084	4)	Applicant Address: 160 NEW EXT DUNDEE 3000
5)	Existing Licence ID NO. NOT APF	e <b>Holder:</b> NOT APPLICABLE LICABLE	6)	Existing Licence Holder Address: NOT APPLICABLE
7)	Type of applicat	tion: NEW OPERATING LICENCE	8)	Operating Licence Number: NOTAVAILABLE
9)	Vehicle Type: M	INIBUS	10)	1 X 15 (SEATED) + 0 (STANDING)
11)	Region: UTHUK	ELA		
12.1	HOUSE 160 NEW STARTING POIN PICK UP 2 KIDS EXTENSION THE	AT 1063 NYANDENI STREET, CARRY ON TO 525 NE	I START BY PICKII EW EXTENSION TO HOOL AFTER THAT	NG UP 5 KIDS AT 869 MASONDO STREET AND MOVE FORWARD TO PICK UP 2 KIDS I CARRY ON AND PICK UP 5 KIDS AT 257 NEW I MOVE FORWARD TO DUNDEE PRIMARY SCHOOL TO OFF-LOAD THEM AND DROP THEM BACK TO THEIR HOMES.

5		transport Department:		GAZETTE		
Z		Transport Province of KwaZulu-Natal		LGKZNG49-2023-MAR REGION: ALL		
1)	Application Nur	nber: APP0151741	2)	Gazette Number: LGKZNG49-2023-MAR		
3)	Applicant: SO Z ID NO. 73082103 Association: NY		4)	Applicant Address: PO BOX 49 IZOTSHA KWAZULU-NATAL 4242		
5)	Existing Licence ID NO. NOT APP	e Holder: NOT APPLICABLE PLICABLE	6)	Existing Licence Holder Address: NOT APPLICABLE		
7)	Type of applicat	tion: NEW OPERATING LICENCE	8)	Operating Licence Number: NOTAVAILABLE		
9)	Vehicle Type: M	IINIBUS	10)	1 X 15 (SEATED) + 0 (STANDING)		
11)	Region: UGU-O	GWINI				
12.1	22067A22067A00	0054999 - NYANDEZULU TO PORT SHEPSTONE	·			
	NDUMENI FARM PROCEED TO P	I TURN OFF DIP TANK, WESELI, BHULUNGA, THAFE ORT SHEPSTONE USING PARAGRAPH 01 DIRECT A	NI KWAHLONGWAND RETURN NYA	TORE ROAD A442, MAPHUMULO, NKOMO, DLANGENI ESIKHALENI, A, BHEQU, BRIDGE, INSINGIZI SCHOOL D1055 BACK TO P55 NDEZULU P55 PROCEED TO PORT SHEPSTONE TURN RIGHT TO URN AROUND PROCEED AND JOIN P55 TO PORT SHEPSTONE TAXI		
12.2	22067A22067A0	0055002 - ESIGQONGWENI TO PORT SHEPSTONE				
	STORE, MDLUN	GWANA, SANGWENI, RANK, BETINIA, SPORT GROL MEMEZI, NORWEGIAN CHURCH, KZT JOIN N2 MAR	JND, KLUSNER FÅ	BOMELA CHURCH, FAITH MISSION, KWATATA, NQOKO BOTTLE RM SETTLEMENT STORE, TURN LEFT IZOTSHA ROBOTS, ZEST, RIGHT INTO MANDELA DRIVE, BATES, PORT SHEPSTONE TAXI		
12.3	22067A2206EZ0	0055003 - ESIGQONGWENI TO MARGATE				
	FROM ESIGQOKWENI CRÈCHE MACHU TURN RIGHT INTO P55 INYANDEZULU KWANTAKA, BOMELA CHURCH, FAITH MISSION, KWATATA, NQOKO BOTTLE STORE, MDLUNGWANA, SANGWENI RANK, BETINA SPORT GROUND, KLUSNER FARM SETTLEMENT STORE, GO THROUGH IZOTSHA ROBOT KWAFOSI, SOUTH COAST MALL, JOIN R620. SHELLY BEACH BUS STOP, UNION MOTORS, ST MITCHEL, UVONGO BUS STOP, DOUGLAS MITCHEL, BIR PARK DROP OFF, FEDERATED TIMBERS, MANABA, LUCKY LOMATI, MIDAS, TURN LEFT AT ROBOT INTO MARINE DRIVE, MARGATE HOTEL, MARGATE SANDS, TURN RIGHT INTO UPLAND ROAD AND TURN RIGHT INTO ERASMUS ROAD, SAPS, AND TURN LEFT INTO R620 TO MARGATE TAXI RANK DIRECT AND RETURN USING THE SAME ROUTE.					
12.4	2206EZ2206EZ0	0055001 - SANGWENI TO MARGATE				
	BOUNDARY TUP	RN AROUND TO P55 TOWARDS, MARGATE DIRECT		GUMBI, MTOLO PICK UP, NKOSI NDWALANE, IZOTSHA RIVER		
12.5	2206F42206EZ00	0055000 - NYANDEZULU TO MARGATE				
	TAXI RANK, BET	FROM OHLANGENI (BOUNDARIES), EZIMANGWENI, MAVUNDLA SCHOOL TURN SHELEMBE FLUSNERS FARM, STAND PIPE, MSIKABA A2410, SANGWENI TAXI RANK, BETHANI SPORT GROUND, BUYANI, CROSS ROBOTS P55, FOSI, SHELLY BEACH BUS STOP, TURN RIGHT AND JOIN R620. PICK & PAY, UNION MOTORS, ST MIKES DROP OFF R620, UVONGO BUS STOP, DOUGLAS MITCHEL BIRD PARK DROP OFF, FEDERATED TIMBERS, MANABA, LUCKYS LOMAN, MIDAS, INTO MARINE DRIVE, ROAD, INTO R620, TO MARGATE TAXI.				
12.6	2206LS22067A10	0054998 - GUGULETHU TO PORT SHEPSTONE				
	CHURCH, FAITH SETTLEMENT S	I CHURCH, KWATATA, NQOKO BOTTLE STORE, MD TORE, TURN LEFT IZOTSHA ROBOTS, ZEST, APOS	LUNGWANA, SAN TODEN, MEMEZI, I	P55 NORTON FARM. NYANDEZULU RANK, KWANTAKA, BOMELA GWENI RANK, BETENIA, SPORT GROUND, FLUSNER FARM NORWEGIAN CHURCH, KZT, JOIN N2 MARBURG AND TURN RIGHT I INTO PORT SHEPSTONE RANK DIRECT AND RETURN.		
	(THESE ARE PIC	CKING AND DROPPINGS).				
	ALTERNATIVE 1					
	MADLALA, MAN	SFIELD FARM, LAYNETTE ROAD, D178 MCHUNU ST	ORE, MBUMBAZI,	PADDOCK ROAD, TURN LEFT AT PLANGWENI, MATHANGE, TURN OFF NORTON FARM, NYANDEZULU TAXI RANK, PROCEED TREET TO PORT SHEPSTONE TAXI RANK DIRECT AND RETURN.		
	ALTERNATIVE 2					
		MAFU, NO. 1 THINGWANA BRIDGE, MADWALENI, KV		MZINDLE, KWA MAFU, NO1. THINGWANA BRIDGE, MADWALENI, ILWAY TRACKING TURN RIGHT P55 USING ROUTE STATE ON		
	ALTERNATIVE 3					
	GUGULETHU D916 OKHALWENI, MADLALA, NSANGWINI, MADLALA TURN RIGHT TO P55 NYANDEZULU, KWANTAKA, BOMELA, KWATATA, ASSEMBLIES OF GOD, SANGWENI, BUYANI, CROSS IZOTSHA ROBOTS P55, FOSI, TURN LEFT MYOLA, DRIVE INN, MC DONALD FARM, NASH GARAGE, BOBOYI RIVER, OSLO BEACH 01, OLSO BEACH 02, DAWN VIEW, SHIP WRECK, HOSPITAL, CORNER STREET, MCARTHUR STREET REYNOLD STREET, DENNIS SHEPSTONE STREET, QUARRY ROAD CROSS ROBOT AT NELSON MANDELA DRIVE INTO RIDER STREET INTO PORT SHEPSTONE TAXI RANK DIRECT AND RETURN.					

		transport		GAZETTE	
2		Transport		LGKZNG49-2023-MAR	
~	ALANSA ALAN	Province of KwaZulu-Natal		REGION: ALL	
1)	Application Nun	nber: APP0151742	2)	Gazette Number: LGKZNG49-2023-MAR	
3)	Applicant: SO Z ID NO. 73082103 Association: NY		4)	Applicant Address: PO BOX 49 IZOTSHA KWAZULU-NATAL 4242	
5)	Existing Licence ID NO. NOT APP	e Holder: NOT APPLICABLE PLICABLE	6)	Existing Licence Holder Address: NOT APPLICABLE	
7)	Type of applicat	tion: NEW OPERATING LICENCE	8)	Operating Licence Number: NOTAVAILABLE	
9)	Vehicle Type: M	IINIBUS	10)	1 X 15 (SEATED) + 0 (STANDING)	
11)	Region: UGU-O	GWINI			
12.1	22067A22067A00	0054999 - NYANDEZULU TO PORT SHEPSTONE			
	NDUMENI FARM PROCEED TO P	I TURN OFF DIP TANK, WESELI, BHULUNGA, THAFENI KWAH ORT SHEPSTONE USING PARAGRAPH 01 DIRECT AND RET	ILONGW. URN NYA	TORE ROAD A442, MAPHUMULO, NKOMO, DLANGENI ESIKHALENI, A, BHEQU, BRIDGE, INSINGIZI SCHOOL D1055 BACK TO P55 NDEZULU P55 PROCEED TO PORT SHEPSTONE TURN RIGHT TO URN AROUND PROCEED AND JOIN P55 TO PORT SHEPSTONE TAXI	
12.2	22067A22067A00	0055002 - ESIGQONGWENI TO PORT SHEPSTONE			
	STORE, MDLUN	GWANA, SANGWENI, RANK, BETINIA, SPORT GROUND, KLU MEMEZI, NORWEGIAN CHURCH, KZT JOIN N2 MARBURG AN	SNER FA	BOMELA CHURCH, FAITH MISSION, KWATATA, NQOKO BOTTLE RM SETTLEMENT STORE, TURN LEFT IZOTSHA ROBOTS, ZEST, RIGHT INTO MANDELA DRIVE, BATES, PORT SHEPSTONE TAXI	
12.3	22067A2206EZ00	0055003 - ESIGQONGWENI TO MARGATE			
	FROM ESIGQOKWENI CRÈCHE MACHU TURN RIGHT INTO P55 INYANDEZULU KWANTAKA, BOMELA CHURCH, FAITH MISSION, KWATATA, NOOKO BOTTLE STORE, MDLUNGWANA, SANGWENI RANK, BETINA SPORT GROUND, KLUSNER FARM SETTLEMENT STORE, GO THROUGH IZOTSHA ROBOTS, KWAFOSI, SOUTH COAST MALL, JOIN R620. SHELLY BEACH BUS STOP, UNION MOTORS, ST MITCHEL, UVONGO BUS STOP, DOUGLAS MITCHEL, BIRD PARK DROP OFF, FEDERATED TIMBERS, MANABA, LUCKY LOMATI, MIDAS, TURN LEFT AT ROBOT INTO MARINE DRIVE, MARGATE HOTEL, MARGATE SANDS, TURN RIGHT INTO UPLAND ROAD AND TURN RIGHT INTO ERASMUS ROAD, SAPS, AND TURN LEFT INTO R620 TO MARGATE TAXI RANK DIRECT AND RETURN USING THE SAME ROUTE.				
12.4	2206EZ2206EZ0	0055001 - SANGWENI TO MARGATE			
		NI TAXI RANK TURN LEFT TO ROAD D1014, MZOTHO PICK L RN AROUND TO P55 TOWARDS, MARGATE DIRECT AND RET		GUMBI, MTOLO PICK UP, NKOSI NDWALANE, IZOTSHA RIVER	
12.5	2206F42206EZ00	0055000 - NYANDEZULU TO MARGATE			
	TAXI RANK, BET	HANI SPORT GROUND, BUYANI, CROSS ROBOTS P55, FOS	I, SHELLY S MITCH	LEMBE FLUSNERS FARM, STAND PIPE, MSIKABA A2410, SANGWENI BEACH BUS STOP, TURN RIGHT AND JOIN R620. PICK & PAY, EL BIRD PARK DROP OFF, FEDERATED TIMBERS, MANABA, LUCKYS	
12.6	2206LS22067A10	0054998 - GUGULETHU TO PORT SHEPSTONE			
	CHURCH, FAITH SETTLEMENT S	I CHURCH, KWATATA, NQOKO BOTTLE STORE, MDLUNGWA	NA, SAN	NORWEGIAN CHURCH, KZT, JOIN N2 MARBURG AND TURN RIGHT	
	(THESE ARE PIC	CKING AND DROPPINGS).			
	ALTERNATIVE 1				
	MADLALA, MANS	SFIELD FARM, LAYNETTE ROAD, D178 MCHUNU STORE, MB	UMBAZI,	PADDOCK ROAD, TURN LEFT AT PLANGWENI, MATHANGE, TURN OFF NORTON FARM, NYANDEZULU TAXI RANK, PROCEED TREET TO PORT SHEPSTONE TAXI RANK DIRECT AND RETURN.	
	ALTERNATIVE 2	L.			
		MAFU, NO. 1 THINGWANA BRIDGE, MADWALENI, KWAMAFU		MZINDLE, KWA MAFU, NO1. THINGWANA BRIDGE, MADWALENI, ILWAY TRACKING TURN RIGHT P55 USING ROUTE STATE ON	
	ALTERNATIVE 3	L.			
	OF GOD, SANGV OSLO BEACH 01	WENI, BUYANI, CROSS IZOTSHA ROBOTS P55, FOSI, TURN L I, OLSO BEACH 02, DAWN VIEW, SHIP WRECK, HOSPITAL, C	EFT MYC	255 NYANDEZULU, KWANTAKA, BOMELA, KWATATA, ASSEMBLIES DLA, DRIVE INN, MC DONALD FARM, NASH GARAGE, BOBOYI RIVER, STREET, MCARTHUR STREET REYNOLD STREET, DENNIS INTO RIDER STREET INTO PORT SHEPSTONE TAXI RANK DIRECT	

		transport		GAZETTE
5		Department: Transport		LGKZNG49-2023-MAR
~	AND AND A SAME	Province of KwaZulu-Natal		REGION: ALL
1)	Application Nun	nber: APP0151749	2)	Gazette Number: LGKZNG49-2023-MAR
3)	Applicant: GL N ID NO. 77040755 Association: MT		4)	Applicant Address: P.O BOX90 HIBBERDENE 4220
5)	Existing Licence ID NO. NOT APP	e Holder: NOT APPLICABLE PLICABLE	6)	Existing Licence Holder Address: NOT APPLICABLE
7)	Type of applicat	tion: NEW OPERATING LICENCE	8)	Operating Licence Number: NOTAVAILABLE
9)	Vehicle Type: M		10)	1 X 15 (SEATED) + 0 (STANDING)
11)	Region: UGU-O			
12.1		0049099 - MTWALUME TO DURBAN METRO		
	MOORE ROAD C			NG THE N2, INTO M4 (ALBERT LUTHULI FREEWAY), LEFT INTO ND PROCEED TO AN APPROVED TAXI RANK AT THE CORNER OF
	STREET, RIGHT			NGATE ROAD, LEFT INTO WARWICK AVENUE, RIGHT INTO ALICE .UTHULI FREEWAY) ALONG THE M4, INTO THE M2 AND PROCEED
12.2	22064C2100HE0	0049100 - MTWALUME TO PORT SHEPSTONE		
	RANK (DROP AN	ME TAXI RANK, ALONG ISIPOFU ROAD TO OLD MAIN ROAD () ND PICK UP) LEFT INTO PORT SHEPSTONE OLD MAIN ROAD, STREET, LEFT INTO NELSON MANDELA AVENUE, RIGHT INT	TURN F	HEPSTONE AND HIBBERDENE) LEFT INTO HIBBERDENE SPAR TAXI RIGHT INTO BAISLY STREET, RIGHT INTO CONNOR STREET, LEFT SHEPSTONE TAXI RANK.
		DAD, RIGHT INTO ANGLICAN CHURCH ROAD, LEFT INTO NEL	SON MA	NDELA AVENUE, RIGHT INTO PORT SHEPSTONE TAXI RANK.
		RGH ROAD INTO INDUSTRIAL AREA, DROP AND PICK AND RE	ETURN I	NTO PORT SHEPSTONE TAXI RANK ALONG THE SAME ROUTE.
	AND INTO ISIPO			KEN STREET LEFT INTO DURBAN OLD MAIN ROAD TO HIBBERDENE AT TURTON INTO MTWALUME TAXI RANK.
		OFU ROAD TO MABHELENI SHAYA MOYA TAXI RANK, DROP A	ND PIC	K UP, AND RETURN TO MTWALUME TAXI RANK.
	OR FROM MTWALUI BAISLY STREET ROUTE INTO RE	, LEFT INTO CONNOR STREET ALONG RIGHT INTO REYNOLI	OAD, R D STREE	GHT INTO PORT SHEPSTONE OLD MAIN ROAD, RIGHT INTO ET INTO PORT SHEPSTONE TAXI RANK AND RETURN ALONG SAME
12.3	22064C22063U0	0047688 - 1.7 FROM MTWALUME TAXI RANK TO UMZUMBE		
	STORE PICK AN TRIBAL AUTHOR			T TURN MSWILILI D946, ALONG RETURN FROM KWAHLONGWA INTO ETSHENI D950 PICK AND DROP ALONG KWAHLONGWA
		ONGWA TRIBAL AUTHORITY ROAD RIGHT TURN INTO PORT O CONNOR STREET ALONG RIGHT TURN TO REYNOLD STRE		ONE OLD MAIN ROAD RIGHT TURN INTO BAISLY STREET ALONG NG LEFT TURN TO PORT SHEPSTONE TAXI RANK.
	RETURN JOURN USE THE SAME	IEY ROUTES AS ABOVE. ALL LOCAL ROUTES DROP AND PICK U	PS.	
12.4	22064C22063V00	0047687 - MTWALUME TO HIBBERDENE		
		JME TAXI RANK TO HIBBERDENE LEFT TURN INTO UMZINTO /AY ALONG LEFT TURN INTO HIBBERDENE SPAR TAXI RANK		AIN ROAD, RIGHT TURN INTO MTWALUME STATION 79 RIGHT TURN
12.5	22064C22066V10	0049101 - MTWALUME TO UMZINTO		
	INTO IFAFA BEA		ŴAY, A	T INTO MTWALUME STATION, NO 79, LEFT INTO N2 FREEWAY, LEFT LONG N2, LEFT INTO PARK RYNIE AND PROCEED TO UMZINTO
	FROM MTWALU	ME TAXI RANK LEFT INTO AND ALONG UMZINTO OLD MAIN F ROAD AND PROCEED RIGHT INTO UMZINTO TAXI RANK.	ROAD, L	EFT INTO ESPERANZA MAIN ROAD TO UMZINTO, RIGHT INTO
	RIGHT INTO PAR PROCEED ALON	NG THE SAME ROUTE TO UMZINTO.	HOSPI	TAL, RIGHT TURN INTO SCOTTBURGH TAXI RANK, DROP OFF, AND
	INTO N2 FREEW	DAD, R104 FROM UMZINTO, LEFT INTO PARK RYNIE ROAD RI		TO N2 FREEWAY, LEFT INTO IFAFA BEACH, R84 DROP AND RETURN IDE OF MTWALUME R79 LEFT INTO PORT SHESPTONE OLD MAIN
		TAXI RANK ALONG MAIN ROAD RIGHT TURN INTO HIBBERD	ENE OL	D MAIN RIGHT INTO MTWALUME TAXI RANK.

		<b>transport</b> Department: Transport Province of KwaZulu-Natal		GAZETTE LGKZNG49-2023-MAR REGION: ALL
12.6	2206LS22066V10	047685 - MTWALUME TO UMZINTO		
	IFAFA BEACH NO		ATT TURN INTO MTWALUME STATION NO.79,LE EEWAY ALONG LEFT TURN INTO PARK RYNIE U N INTO UMZINTO TAXI RANK.	
	-OR-			
	RIGHT INTO UM2 SCOTTBURGH H	ZINTO MAIN ROAD ALONG RIGHT TURN IN	OLD MAIN ROAD ALONG LEFT TURN INTO ESF ITO UMZINTO TAXI RANK OR RIGHT TURN INTO IH HOSPITAL RIGHT TURN INTO SCOTTBURGH IMZINTO TAXI RANK.	PARK RYNIE OLD MAIN ROAD ALONG
	BACK INTO N2 F	AD UMZINTO LEFT TURN INTO PARK RYN	NIE ROAD RIGHT TURN INTO N2 FREEWAY ALO SHT TURN ALONG MTWALUME 79 LEFT TURN IN	
	-OR-			
	RETURN FROM RANK.	JMZINTO TAXI RANK ALONG MAIN ROAD	RIGHT TURN INTO HIBBERDENE OLD MAIN RO	AD ALONG RIGHT TURNS MTWALUME TAXI
12.7	2206LS22067A10	047684 - MTWALUME TO PORT SHEPSTO	NE	
	DROP AND PICK	UP THEN TURN LEFT INTO PORT SHEPS LEFT TURN INTO REYNOLD STREET ALO	D PORT SHEPSTONE AND HIBBERDENE TURN TONE OLD MAIN ROAD ALONG RIGHT TURN IN NG LEFT TURN INTO NELSON MANDELA AVENI	TO BAISLY STREET RIGHT TURN INTO CONNOR
	-OR-			
			HURCH ROAD ALONG LEFT TURN INTO NELSOI DAD INTO FACTORIES DROP AND PICK BACK IN	N MANDELA AVENUE ALONG RIGHT TURN INTO ITO PORT SHEPSTONETAXI RANK.

		transport Department:		GAZETTE LGKZNG49-2023-MAR	
4	ALL	Transport <b>Province of KwaZulu-Natal</b>		REGION: ALL	
1)	Application Nur	nber: APP0151767	2)	Gazette Number: LGKZNG49-2023-MAR	
3)	Applicant: NE Z ID NO. 61030803 Association: GA		4)	Applicant Address: HOUSE NO 1822 GAMALAKHE LOCATION WARD 5 4249	
5)	Existing Licenc ID NO. 5708315	e Holder: FW ZULU 508088	6)	Existing Licence Holder Address: P.O BOX 1708 PORT SHEPSTONE 4240	
7)	Type of application	tion: DECEASED TRANSFER	8)	Operating Licence Number: LGKZN1003001474	
9)	Vehicle Type: N	IINIBUS	10)	1 X 15 (SEATED) + 0 (STANDING)	
11)	Region: UGU-O	GWINI			
12.1	2206EX2206EZ0	0055111 - GAMALAKHE TO MARGATE.			
	FROM GAMALAKHE TAXI RANK, TURN RIGHT INTO BUSHVALE ROAD, TURN LEFT INTO BOBBY LOCK, TURN RIGHT INTO TEDDER ROAD AND BACK, TURN LEFT ONTO LOUIS BOTHA AVENUE, TURN RIGHT INTO BOBBY LOCK, TURN, RIGHT ONTO LINKS ROAD, TURN RIGHT ONTO ROOSEVELDT ROAD PASS SEASLOPES, PROCEED TO WARTSKI DRIVE, THROUGH ERASMUS ROAD, TURN RIGHT ONTO LINKS ROAD, TURN RIGHT ONTO ROOSEVELDT ROAD MARINE DRIVE, TURN RIGHT ONTO R102, TURN LEFT ONTO BAZLEY STREET, TURN LEFT ONTO REVIOLD STREET, TURN LEFT ONTO DENNIS SHEPSTONE STREET AND BACK, TURN LEFT ONTO RYDER STREET, TURN RIGHT ONTO ESCOMBE STREET, TURN LEFT ONTO REYNOLD, TURN LEFT ONTO MBANGO VALLEY ROAD AND BACK TO ALBERSVILLE ROAD, TURN LEFT ONTO UMZIMKHULU SUGAR MILL ROAD PROCEED TO MARBURG, TUR RIGHT ONTO R102 AND BACK, TURN LEFT ONTO MAIN HARDING ROAD OR PROCEED TO 102 AND BACK TO PORT SHEPSTONE.				
	STOPPING POIN	NTS.			
	FROM GAMALAKHE TOWNSHIP, INKULU, QINABOUT, ESIGEDLENI, EMQOLOMBENI, ESIKHALENI, THEMBALIHLE AND KWAXABA TO MARGATE, PICKII UP AND DROPPING OFF PASSENGERS IN THE FOLLOWING AREA: MARGATE EXTENSION 3&7, EZINSIMBI/ LUSTRE PLATING, MARGATE PRIVATE HOSPITAL MARGATE SPORT SCHOOL, MARGATE PRE-PRIMARY SCHOOL, MARGATE PRIMARY SCHOOL, SOUTH COAST ACADEMY, MARGATE POLIC STATION, VILLAGE OF HAPPINESS, CHECKERS, PICK N PAY, SHOPRITE CHECKERS, KWAMALANDELA, KWAGXAGXA, ENKONGWENI, MANABA, EZINYONINI, IVUNGU, IKOMITI ST MICHAEL'S SURF BAY, SHELLY BEACH, MYOLA BEACH TERMINUS, OLD MAC DONALD, DRIVE-IN, DAWN VIEW, NASI SERVICE STATION, PORT SHEPSTONE / ESAVIDI TECHNICAL COLLEGE, OGWINI REGIONAL OFFICE, OSLO BEACH, ZEBRA/MBANGO VALLEY, PICK 'N PAY, PORT SHEPSTONE PROVINCIAL HOSPITAL, PORT SHEPSTONE POST OFFICE, SHOPRITE CHECKERS IN PORT SHEPSTONE TOWN, PORT SHEPSTONE HIGH SCHOOL, PORT SHEPSTONE JUNIOR PRIMARY SCHOOL, PORT SHEPSTONE SENIOR PRIMARY, SUID-NATAL HOERSKOOL, PORT SHEPSTONE PRIMARY SCHOOL, PORT SHEPSTONE SECONDARY SCHOOL, JAIHINDU PRIMARY SCHOLL, MARBURG SECONDARY SCHOOL, MARBURG PRIMARY SCHOOL, PORT SHEPSTONE SECONDARY SCHOOL, JAIHINDU PRIMARY SCHOLL, MARBURG SECONDARY SCHOOL, MARBURG PRIMARY SCHOOL, PAR SHEPSTONE SECONDARY SCHOOL, JAIHINDU PRIMARY SCHOLL, MARBURG SECONDARY SCHOOL, MARBURG PRIMARY SCHOOL, PAR SCHOOL, MERLEWOOD SECONDARY SCHOOL, MERLEWOOD PRIMARY SCHOOL AND SUID-NATAL PRIMEF SKOOL, AND BACK.				
12.2	2206EX2206EZ0	0056417 - GAMALAKHE VIA MARGATE VIA IVUNGU/ST MIC	HAEL/SHE	LLY BEACH/IZOTSHA ROUTE DESCRIPTION:	
	FROM GAMALAKHE TOWNSHIP OUR TAXIS PROCEED ONTO LAMALIA STRAIGHT TO ST MICHAEL'S, TURN LEFT ONTO MARINE DRIVE, PAST SURF BAY, ESKOM, SHELLY BEACH AND BACK STILL USING MARINE DRIVE, TURN LEFT INTO MARGATE TOWN, TURN RIGHT ONTO ERASMUS ROAD, PROCEED TO WARSTKI DRIVE ONTO ROOSEVELDT STREET PICKING UP AND DROPPING OF PASSENGERS, PROCEED ONTO TEDDER STREET, ACROSS BOBBY LOCK AND BACK, USING THE SAME ROUTE AS MENTIONED - ABOVE BACK TO GAMALAKHE TOWNSHIP.STOPPING POINTS: MARGATE - GAMALKHE ASSOCIATION'S TAXIS PICK UP AND DROP OFF PASSENGERS FROM GAMALAKHE TOWNSHIP.INKULU, THEMBALHLE, EMOOLOMBENI, ENSAMUWINI, QIMAABOUT, ESIGEDLENI, KWAXABA, ST MICHAELS, SHELLY BEACH, IVUNGU EZINYONINI, MANABA, ENKONGWENI, MARGATEIN TOWN, VILLAGE OF HAPPINESS, MARGATE PRIVATE HOSPITAL, MARGATE SPORT SCHOOL, MARGATE PRE-PRIMARY, MARGATE PRIMARY, SOUTH COAST ACADEMY, AND EZINSIMBINI, LUSTRE PLATING OR VIA ZOTSHA USING BUSHYVALE ROAD ZOTSHA, TURN RIGHT ONTO R39, IE SHELLY BEACH, JOIN MARINE DRIVE TO MARGATE.				
12.3	2206EX22067A0	0056418 - GAMALAKHE VIA MARGATE TO PORT SHEPSTO	NE ROUTE	DESCRIPTION	
	MARGATE - GAMALAKHE VIA MARGATE TO PORT SHEPSTONE ROUTE DESCRIPTION MARGATE - GAMALAKHE TAXI OWNERS ASSOCIATION TAXIS FROM THEIR PICK UP POINT IN MARGATE TOWN PICK UP PASSENGERS FROM MARGATE USING MARINE DRIVE, TURN RIGHT ONTO ERAMUS ROAD, PROCEED TO WARSTKI DRIVE, ROOSEVELDT STREET, TURN RIGHT ONTO ALEXANDER ROAD, TURN RIGHT ONTO TEDDER STREET, PROCEED TO LOUIS BOTHA AVENUE, LINKS ROAD, BOBBY LOCK AND BACK TO PETER ROAD, PROCEED TO ROOSEVELDT STREET, WARSTKI DRIVE, TURN LEFT ONTO R620, PROCEED TO MARINE DRIVE, TURN RIGHT ONTO R102, TURN LEFT ONTO BAZLEY STREET, TURN RIGHT ONTO CONNER STREET, TURN LEFT ONTO REVNOLD STREET, TURN LEFT ONTO MBANUO VALLEY ROAD AND BACK, TURN LEFT ONTO ALBERSVILLE ROAD, TURN LEFT ONTO UMZIMKHULU/OLD DURBAN ROAD, TURN RIGHT ONTO N2 AND BACK. TURN LEFT ONTO ALBERSVILLE ROAD, TURN LEFT ONTO UMZIMKHULU/OLD DURBAN ROAD, TURN RIGHT ONTO N2 AND BACK. TURN LEFT ONTO ALBERSVILLE ROAD, TURN LEFT ONTO MARGATE USING THE SAME ROUTE AS MENTIONED ABOVE. STOPPING POINTS: OUR TAXIS FROM OUR PICK UP POINTS IN MARGATE PICK UP AND DROP OFF PASSENGERS FROM THE FOLLOWING AREAS: CHECKERS, PRIDE AND PRIDE, MARGATE TOWN, MARGATE POLICE STATION, PICK 'N PAY, SHOPRITE CHECKERS, MARGATE SPORTS SCHOOL, MARGATE PRE - PRIMARY, VILLAGE OF HAPPINESS, MARGATE POLICE STATION, PICK 'N PAY, SHOPRITE CHECKERS, MARGATE SPORTS SCHOOL, MARGATE PRE - PRIMARY, VOLA, BEACH TERMINUS, DRIVE INN, DAWN VIEWODI MAC DONALD, NASA SERVICE STATION, PORT SHEPSTONE				

		<b>transport</b> Department: Transport Province of KwaZulu-Natal	GAZETTE LGKZNG49-2023-MAR REGION: ALL
12.4		0055114 - GAMALAKHE TO PORT SHEPSTONE VIA SHELLY BEACH	
	PROCEED TO RESHEPSTONE ST LEFT ONTO MBA ROAD, TURN RIG	REET AND BACK, TURN LEFT ONTO RYDER STREET, TURN LEFT NGO VALLEY AND BACK, TURN LEFT ONTO ALBERVILLE ROAD, " INT ONTO N2 AND BACK TO R102, TURN LEFT ONTO MAIN HARDI	, TURN RIGHT ONTO REYNOLD STREET, TURN LEFT ONTO DENNIS ONTO BAZLEY STREET, TURN LEFT ONTO REYNOLD STREET, TURN URN LEFT ONTO UMZIMKHULU SUGAR MILL ROAD /OLD DURBAN
	STOPPING POIN	NTS.	
	PASSENGERS IN DRIVE IN NASH SHEPSTONE PR SCHOOL, PORT SHEPSTONE PR		XH TERMINUS, DAWN VIEW, OLD MAC DONALD, SHELLY BEACH, GO VALLEY, OGWINI REGIONAL OFFICE, PICKS PAY, PORT E CHECKERS, O.K. FURNITURE STORE, PORT SHEPSTONE HIGH IARY, SUD-NATAL HOERSKOOL, SUID-NATAL PRIMERE SKOOL, PORT MARY, R.A. ENGAR PRIMARY, MARBURG PRIMARY, MERLEWOOD
12.5	2206EX22067A00	0056412 - GAMALAKHE TO PORT SHEPSTONE ROUTE DESCRIPTIO	DN:
	ROAD TO ESCO RIGHT ONTO NZ ROAD, PROCEE LOCK ROAD, TU BUSHVALE ROA LEFT ONTO BUS FOLLOWING AR ZEBRA / MBANG SHEPSTONE HC BEACH TERMINI GARAGE, ENGIN CHECKERS, CHI HOSPITAL, MAR PLATING, KWAM	MBE STREET, TÜRN RIGHT ONTO AIKEN STREET, TURN LEFT ON /R102, TURN LEFT ONTO R620, TURN LEFT ONTO MARINE DRIVE, D ONTO WARTSKI DRIVE, PROCEED TO ROOSEVELDT ROAD, TUI RN ONTO LOUIS BOTH AVENUE, TURN LEFT ONTO LINKS ROAD, TU RN ONTO LOUIS BOTH AVENUE, TURN RIGHT TO LINKS ROAD, TU HVALE ROAD TO GAMALAKHE OR BACK TO PORT SHEPSTONE. S EAS:- GAMALAKHE TOWNSHIP, INKULU, QINABOUT, ESIGEDLENI, O VALLEY, OGWINI REGIONAL OFFICE, NASH SERVICE STATION, SPITAL, PICK 'N PAY, PORT SHEPSTONE POST OFFICE, O.K. FUR JS, MYOLA, SURF BAY, ST MICHAEL'S SHELLY BEACH, ESKOM, IN IE GARAGE, SPAR SUPERMARKET, MANABA, ENKONGWENI, MAF ECKERS, MARGATE POLICE STATION, PICK 'N PAY, VILLAGE OF H GATE PRE-PRIMARY, MARGATE PRIMARY, MARGATE AIRPORT, S IALANDELA, MARGATE EXTENSION 3&7.	AN LEFT ONTO TEDDER ROAD AND BACK, TURN LEFT ONTO BOBBY PROCEED TO BOBBY LOCK ROAD, AND TURN RIGHT ONTO JRN LEFT TO TEDDER ROAD, PROCEED TO ALEXANDER ROAD, TURN STOPPING POINTS: PICK UP AND DROP OF PASSENGERS FROM THE KWAXABA, EMQOLOMBENI, MARBURG, PORT SHEPSTONE TOWN, PORT SHEPSTONE / ESAVIDI TECHNICAL COLLEGE, PORT NITURE, SHOPRITE CHECKERS, OLD MAC DONALD, DAWN VIEW, UNGU, IKOMITI EZINYONINI, MANABA FEDERATED TIMBERS, BP GATE TOWN, CHECKERS, SHOPRITE TOWN, CHECKERS, SHOPRITE APPINESS, MARGATE SPORTS SCHOOL, MARGATE PROVINCIAL
12.6	2206EX22067A00	0056413 - GAMALAKHE TO PORT SHEPSTONE VIA IZOTSHA	
	HARDING ROAD MBANGO VALLE SHEPSTONE ST ONTO R102, TUF STOPPING POIN IMKULU, QINABS FOLLOWING AR MARBURG SECC PRIMARY, PORT SUID-NATAL HO	/ N2 AND BACK, TURN LEFT ONTO UMZIMKHULU SUGAR MILL RO Y ROAD AND BACK, TURN RIGHT ONTO ALBERSVILLE ROAD, PR REET, PROCEED TO MARINE DRIVE AND BACK, TURN RIGHT ONT NI LEFT ONTO R102, TURN LEFT ONTO AIKEN STREET AND TURN TS: GAMALAKHE - MARGATE TAXI OWNERS ASSOCIATION'S TAX JUT, ESIGEDLENI, EMOOLOMBENIAND THEMBALIHLE FULL OF PA EA:- IZOTSHA, EMNQAMULEZWENI, SKOGHEIM, MARBURG BATES JNDARY, MELERWOOD SECONDARY, MERLEYWOOD PRIMARY, N	DOEED ONTO REYNOLD STREET, TURN RIGHT ONTO DENNIS PORT O REYNOLD STREET, TURN LEFT ONTO BAZLEY STREET, TURN LEFT I LEFT ONTO ESCOMBE STREET AND BACK TO GAMALAKHE. IS TRANSPORT PASSENGERS FROM GAMALAKHE TOWNSHIP, SSENGERS PICKING AND DROPPING OF PASSENGERS IN THE AND PORT SHEPSTONE TOWN, PICK AND DROP OFF LEARNERS AT HERLEWOOD PRE-PRIMARY. MARBURG PRIMARY, R.A ENGAR SECONDARY, PORT SHEPSTONE JUNIOR AND SENIOR PRIMARY, 'PSTONE HIGH SCHOOL, PICK 'N PAY, PORT SHEPSTONE POST

		<b>transport</b> Department: Transport Province of KwaZulu-Natal		GAZETTE LGKZNG49-2023-MAR REGION: ALL
1)	Application Num	ber: APP0151768	2)	Gazette Number: LGKZNG49-2023-MAR
3)	Applicant: JZ MN ID NO. 66020555 Association: EN		4)	Applicant Address: 1400 BOROUGH ROAD CATO MANOR 4091
5)	Existing Licence ID NO. NOT APP	Holder: NOT APPLICABLE LICABLE	6)	Existing Licence Holder Address: NOT APPLICABLE
7)	Type of applicati	on: NEW OPERATING LICENCE	8)	Operating Licence Number: LGKZN1103000148
9)	Vehicle Type: MI	NIBUS TAXI	10)	1 X 9-16 (SEATED) + 0 (STANDING)
11)	Region: NINGIZM	/U 1		
12.1	FROM AN APPRO ALONG THE WAY ALEXANDER AVE	'),LEFT INTO P725 INTO MANGOSUTHU HIGHWAY, RIG NUE, INTO ALEXANDER AVENUE TAXI RANK, ISIPING	O AND RETUR	017, LEFT INTO D1011, INTO INWABE ROAD (PICK UP AND DROP ICE MCAIZENI DRIVE, RIGHT INTO OLD MAIN ROAD, RIGHT INTO N INTO AND ALONG ALEXANDER AVENUE, INTO THOMAS AVENUE (AMENI ALONG THE REMAINDER OF THE FORWARD ROUTE IN

		transport		GAZETTE
2		Department:		LGKZNG49-2023-MAR
4		Transport Province of KwaZulu-Natal		REGION: ALL
1)	Application Nun	nber: APP0151771	2)	Gazette Number: LGKZNG49-2023-MAR
3)	Applicant: RM S ID NO. 81031452 Association: MA		4)	Applicant Address: P.O BOX 14193 MADADENI 2951
5)	Existing Licence ID NO. 45011204	e Holder: ME SEBEKO 460087	6)	Existing Licence Holder Address: P.O BOX 14193 MADADENI 2951
7)	Type of applicat	tion: RENEWAL AND DECEASED TRANSFER	8)	Operating Licence Number: LGKZN0103000650
9) 11)	Vehicle Type: M Region: AMAJU		10)	1 X 15 (SEATED) + 0 (STANDING)
12.1	FROM KWAHOF RIVERSIDE HOL SECTION 1 RAN PROCEED STRA STATION MADAI NEW TOWNSHIF AND TURN RIGH LEFT AT KIRKLA SAME ROUTE TT SAME ROUTE TT RIGHT AT ROBC PROCEED STRA STREET, TURN F RETURN WITH S	ISING AT FOUR WAY STOP PROCEED STRAIGHT VIA ME K PROCEED STRAIGHT TURN LEFT AT KWAMAVUSO CO UGHT TURN RIGHT AT EMBONGOLWENI CHURCH, VIA BF DENI AT ROBOT TURN RIGHT TO INGAGANE INTERSECT P AT KEYWAY MOTORS (MASTUKUSA) ROBOT PROCEED IT INTO ALLEN STREET TO NEWCASTLE, VIA ARBOR PAF IND STREET, TURN RIGHT AT VOORTREKKER STREET PI D MADADENI TOWNSHIP. TURN RIGHT AT KEYWAY MOTO TRIES AND HEAVY ENGINEERING INDUSTRY), PROCEED DT VIA KARDBRO TESTING STATION, TURN RIGHT ENTER INGHT INTO VOORTRKKER STREET PROCEED STRAIGHT GAME ROUTE TO MADADENI TOWNSHIP.	THE RIVERS THODIST CH PRNER HOUS OGARAGE VI ION, TURN RI OSTRAIGHT E ROCEED STF ORS ROBOT STRAIGHT E HARDWICK RTHERS, INT(	IDE PROCEED STRAIGHT ON ROAD BETWEEN SECTION 3 AND URCH VIA SECTION 1 CLINIC AND TAXI RANK,TURN RIGHT AT E PROCEED STRAIGHT TURN LEFT AT LUTHERAN CHURCH A AMAJUBA DISTRICT OFFICE IKHWEZI SECTION AND VIA SAPS IGHT AT THE ROBOT CROSSING INGAGANE RIVER VIA MATUKUSA VIA RAILWAY STATION KARBOCHEM,TURN LEFT ENTER ROAD N11 USES,PROCEED ON ALLEN STREET ENTER NEWCASTLE, TURN VAIGHT ACROSS TERMINUS STREET TAXI RANK RETURN WITH INTO ALBERT WESSWLS ROAD VIA EMABHODINI(NEWCASLE NGEN GARAGE VIA FOUR WAY STOP PROCEED STRAIGHT,TURN STREET,TURN LEFT AT KINGS HOTEL INTO HARDING STREET D ALLEN STREET PROCEED STRAIGHT,TURN LEFT AT KIRKLANDS ERMINUS STREET ENTER NEWCASTLE APPROVED TAXI RANK
12.2	FROM KWABES AND 5), VIA WAL MAGISTRATES ( RAILWAY STATI STATION/NEWC STREET ENTER (ISCOR PTY LTE TURN RIGHT AT RIGHT PROCEE TURN RIGHT TO TURN LEFT ENT ENTER NEWCAS	L TO WALL SHOP, VIA SURGERY, VIA EZINCWADINI, VIA DFFICE, VIA POLICE STATION, TURN RIGHT AT INGAGAN ON, VIA KARBOCHEM, TURN LEFT OR ENTER N11 ROAD ASTLE HIGH SCHOOL, TURN LEFT AT KIRKLAND STREE APPROVED NEWCASTLE TAXI RANK. RETURN WITH SAI 0, TURN OFF. TURN LEFT AT EMATSHENI AMHLOPHE PF T-JUNCTION, TURN LEFT AT ROBOT BEER WHOLESALE D ON ROAD, VIA SECTION 5, AMAJUBA COLLEGE, MAGIS INGAGANE INTERSECTION. AT KEWWAY MOTORS (MAT ER ROAD 11 AND TURN RIGHT INTO ALLEN STREET TO	MAZIBUYE 1 IE INTERSEC , TURN RIGH T, TURN RIGI ME ROUTE T ROCEED STR E, ENTER RO. STRATES OFI TUKUSA) ROI NEWCASTLE T VOORTREH	HT AT VOORTREKKER STREET PROCEED ACROSS TERMINUS O MADADENI TOWNSHIP OR FROM BESTER STOP T-DISJUNCTION AIGHT VIA OLD KZT DEPOT, VIA WORLD OF PRAISE CHURCH, AD BETWEEN SECTION 2 EAST AND SECTION 5 WEST, TURN FICE AND POLICE STATION PROCEED TO INGAGANE T-JUNCTION, BOT PROCEED STRAIGHT VIA RAILWAY STATION KARBOCHEM, I. VIA ARBOR PARK TOWN HOUSES, PROCEED ON ALLEN STREET KKER STREET PROCEED ACROSS TERMINUS STREET ENTER
12.3	FROM N SECTIO CLINIC OR RIGH MUZIKAYISE JUI BREWERY VIA V CENTRE. AT RO INGAGANE ROB ROAD. VIA LIGH LEFT AT KIRKLA	IT. TURN RIGHT ENTER M SECTION. TURN RIGHT AT RO. NIOR PRIMARY, TURN RIGHT ENTER L SECTION STRAIG INGINIA SUPERMARKET, VIA MADADENI LIGHT INDUSTR BOT TURN RIGHT ENTER MAIN ROAD P483 FROM NEWC OT CROSS-OVER INGAGANE RIVER TURN LEFT AT KEY T AND TEXTILE INDUSTRIES EMABHODINI TO NEWCAST	AD INTERSE HT TURN LE RIES, VIA BIN XASTLE TO O WAY MOTOR LE VIA PROT	ROAD FROM P1 STOP, VIA POST BOX, TURN LEFT AT STAFFORD CTION VIA DEDANGIFUNDE HIGH SCHOOL, TURN LEFT FT ON ROAD BETWEEN SECTION 7 AND SECTION 6 TO MADADENI DA HARDWARE MOYOMUHLE TAXI RANK AND COMMUNITY SIZWENI, BUFFALO FLATS AND UTRECHT TO NEWCASTLE AT S ROBOT INTO ASIPHEPHE ROAD ENTER ALBERT WESSELS TECTION SERVICE TURN RIGHT ALLEN STREET PROCEED TURN ROSS TERMINUS STREET, ENTER APPROVED NEWCASTLE TAXI
12.4	FROM R-SECTIC VIA ZENZELE SH AMAJUBA TECH SERVICE, TURN ASIPHEPHE RO/ ALTERNATIVE R	10PPING COMPLEX, VIA MADADENI HOSPITAL, TURN RI NOLOGY CENTRE, TURN LEFT ENTER SECTION 2, VIA A LEFT AT INGAGANE INTERSECTION ROBOT ROAD 483, AD, PROCEED STRAIGHT ENTER ALBERT WESSELS ROA IOUTE	GHT AT INTE MAJUBA COI VIA MATUKU AD, VIA EMAE	ON AND SECTION 6, TURN LEFT RASTA PAZZA SHOP, STRAIGHT, RSECTION, VIA CRIPPLE CENTRE AND VIA CIRCUIT OFFICE, VIA LLEGE, VIA MAGISTRATES OFFICES AND MADADENI POLICE SA NEW SETTLEMENT, AT AMATUKUSA ROBOT, TURN RIGHT INTO 3HODINI TEXTILE AND LIGHT INDUSTRIES. ARY SCHOOL, TURN RIGHT AT MCEBOWOLWAZI PRIMARY
	SCHOOL, TURN SUPERMARKET AMAJUBA TECH STRAIGHT, VIA I PROTECTION SI	LEFT AT L POST OFFICE BOX, TURN LEFT AT HOUSE LS VIA MADADENI HOSPITAL, TURN RIGHT AT ROAD INTEF NOLOGY, TURN LEFT, ENTER SECTION 2 ROAD, VIA AM. KHWEZI STATION, TURN RIGHT AT ASIPHEPHE ROAD, E ERVICES, TURN RIGHT, ENTER ALLEN STREET, PROCEE STREET, PROCEED ACROSS TERMINAL STREET, ENTEI	97, TURN RIG RSECTION, V AJUBA COLL INTER ALBEF ED STRAIGHT	3HT AT MAZULU HIGH SCHOOL, TURN LEFT AT ZENZELE IA CRIPPLE CENTRE, VIA EDUCATION CIRCUIT OFFICE, VIA EGE, VIA MAGISTRATES OFFICE AND SAPS STATION, PROCEED AT WESSELS ROAD, VIA AMABHODINI PROCEED STRAIGHT, VIA
12.5	LISTER FARM/SI THEKU RIVER/B AT MKHULUKHU TURN LEFT AT L ENTERPRISE, TI MATERIAL SUPP NEWCASTLE TO ALBERT WESSE RIGHT INTO ALL	UTHELEZI SHOP 1087, VIA HLONIPHANI REST ON THE RI ILU STORE, TURN RIGHT AT KUSAKUSA/SOMETHING XM OKOTHWAYO BRICK BLOCKS, TURN RIGHT AT EKHAMD URN RIGHT AT MADADENI BREWERY VIA VIRGINIA SUPP <sup>1</sup> LY STORE, STRAIGHT MOYOMUHLE TAXI RANK VIA COI O SOIZWENI UTRECHT- STRAIGHT ACROSS INGAGANE R LS DRIVE OR STRAIGHT, VIA RAILWAY STATION KARBO	IGHT, ENTER 1 SECTION, V DUZE LIQUOR ERMARKET, V MMUNITY CE RIVER ROBOT CHEM OFF-F	AMILY PACK STORE, TURN RIGHT STRAIGHT, ACROSS THE IP 1 SECTION (MTN ARIAL) BUHLEBOMSHADO SHOP, TURN LEFT IA EYAKHO COMPLEX GO STRAIGHT VIA EKUPHAKAMENI STORE, STORE L SECTION, VIA MADODA BUTCHERY AND CAFÉ /IA MADADENI LIGHT TEXTILE INDUSTRIES, VIA BINDA BUILDING NTRE. AT ROBOT TURN RIGHT ENTER MAIN ROAD FROM 'TO THE NEXT ROBOT VIA KEYWAY MOTORS, RETURN RIGHT TO IAMP, TURN LEFT ENTER N11 ABOUT 1 KILOMETER DRIVE TURN ET) TURN LEFT AT KIRKLAND STREET, TURN RIGHT AND DRIVE
12.6	FROM NEWCAS ACROSS TERMI PROCEED STRA TURN LEFT AT (	NUS STREET, INTO VOORTREKKER STREET, TURN LEFT NGHT VIA ARBOR PARK SUBURBS, TURN LEFT ENTER N	T AT KIRKLAN 111 ROAD PR N THE SAME	M NEWCASTLE TAXI RANK IN NEWCASTLE PROCEED STRAIGHT ND STREET, TURN RIGHT AT ALLAN STREET (MAIN STREET) OCEED STRAIGHT, TURN RIGHT INTO P483 PROCEED STRAIGHT ROAD TO CAVERN ROBOT, TURN LEFT AT ROBOT, ENTER P483 N ENTER R34 ROAD PROCEED.

		transport	GAZETTE
Q2		Department:	LGKZNG49-2023-MAR
		Transport	REGION: ALL
	ANNE AND	Province of KwaZulu-Natal	nedion. Ale
12.7	FROM NEWCAS	N11, TURN LEFT TO HELPMEKKAR, TU	IT AT VOORTREKKER, TURN LEFT TO KIRKLAND STREET, TURN RIGHT ENTER ALLEN STREET, RN TO PETERS ROAD, TURN RIGHT TO COLENSE ROAD, TURN LEFT TO R103, ENTER ENTER APPROVED ESTCOURT TAXI RANK. RETURN WITH THE SAME ROUTE TO NEWCASTLE.
12.8	FROM NEWCAS		ACROSS TERMINUS STREET ENTER VOORTREKKER STREET TURN LEFT AT KIRKLAND STREET, 111 JOIN CRAWCHAW STREET, TURN LEFT ENTER LADYSMITH APPROVED TAXI RANK RETURN
12.9	FROM NEWCAS STREET, TURN INDUSTRIAL, TU	RIGHT ENTER ALLEN STREET, TURN LE JRN RIGHT TO COLENSO ROAD, TURN F	ZBURG. ICROSS TERMINUS STREET, ENTER VOORTREKKER STREET, TURN LEFT TO KIRKLAND IFT TO N11, TURN LEFT TO HELPMEKKAR ROAD, TURN RIGHT TO PETERS ROAD THROUGH IGHT TON3, TURN LEFT TO CHURCH STREET, TURN LEFT TO EAST STREET ENTER WITH THE SAME ROUTE TO NEWCASTLE.
12.10	FROM NEWCAS KIRKLAND STRE PETERS ROAD,	EET, TURN RIGHT ENTER ALLEN STREE TURN RIGHT TO COLENSO ROAD, TURI GHT TO MNGENI ROAD ENTER APPROV	ACROSS TERMINUS STREET, TURN RIGHT AT VOORTREKKER STREET, TURN LEFT INTO T PROCEED STRAIGHT, TURN RIGHT TO N11, TURN LEFT TO HELPMEKKAR, TURN RIGHT TO N LEFT TO R103, TURN LEFT TO N3, TURN LEFT TO ALICE STREET, TURN LEFT TO ALBERT ED DURBAN TAXI RANK CORNER OF UMNGENI ROAD AND OSBORN ROAD. RETURN WITH THE
12.11	FROM MADADE	0057631 - MADADENI TO ALL SECTIONS NI SHOPRITE SHOPPING CENTRE TO AI PRITE SHOPPING CENTRE.	S LI SECTIONS WITHIN MADADENI TOWNSHIP. PICK AND DROP TO AND FROM AND TURN TO
12.12	FROM TAXI RAI STREET, PROCI TURN RIGHT IN STRAIGHT VIA A	EED STRAIGHT TURN RIGHT AT DRAKEI TO AMETHYST ROAD PROCEED STRAIG	TAT VOORTREKKER STREET TURN LEFT INTO KIRKLAND STREET, TURN LEFT INTO ALLEN NSBURG DRIVE PROCEED STRAIGHT, VIA MONTE VISTA, TURN LEFT INTO AQUAMARINE DRIVE, SHT TURN RIGHT AT DRAKENSBURG DRIVE, TURN LEFT INTO VICTORIA ROAD PROCEED G CENTRE, TURN RIGHT AT ROBOT INTO ALLEN STREET PICK AND DROP TO AND FROM.
12.13	FROM MADADE VOORTREKKER LEFT INTO N11 INTERSECTION BP GARAGE ON STRAIGHT VIA M	I STREET, TURN LEFT AT KIRKLAND STF ROAD PROCEED STRAIGHT TURN RIGH ENTER R34 ROAD PROCEED STRAIGHT I ROAD TO VRYHEID, TURN RIGHT AT CI MELMOTH, TURN LEFT AT ENKWALINI N	ANK. FROM NEWCASTLE TAXI RANK PROCEED ACROSS TERMINUS STREET INTO REET, TURN RIGHT AT ALLEN STREET PROCEED STRAIGHT VIA ARBOR PARK SUBURB, TURN T TO P483 ROAD VIA BLAAUBOSCH OSIZWENI TO UTRECHT, TURN RIGHT AT UTRECHT ROAD T TURN LEFT AT BLOODRIVER ENTER R33 ROAD AND R34 PROCEED STRAIGHT VIA STILWATER ROSS ROADS BEFORE ENTERING VRYHEID PROCEED ON R34 ROAD VIA VRYHEID PROCEED DUNDULU AREA PROCEED STRAIGHT ON R34 ENTER EMPANGENI MAIN ROAD TURN RIGHT AT PANGENI, RETURN SAME ROUTE TO MADADENI SECTION 6 NEWCASTLE.
12.14	2100F571005R1	0057656 - NEWCASTLE TO FRANKFORT	
	AND TURN LEFT	F TO ROAD R34 TURN RIGHT TO R103 A	XER STREET AND TURN LEFT TO 34 KIRKLAND STREET AND TURN LEFT TO 31 ALLEN STREET ND TURN LEFT TO R34 ENTER WITH BACK STREET FRANKFORT WITH RIGHT AND TURN RIGHT K IN FRANKFORT AND RETURN USING THE SAME ROUTE.
12.15	2100F52202BQ0	0057662 - NEWCASTLE TO NORMANDEE	EN
			TREET TURN LEFT WITH SUTHERLAND STREET TURN RIGHT WITH SCOTT STREET TO ND DROP RETURNING USING SAME ROUTE.
12.16	2202BQ2207B50	0057663 - NEWCASTLE TO UTRECHT	
			TREET TURN LEFT TO 34 KIRKLAND STREET AND TURN LEFT TO 31 ALLEN STREET AND TURN AD AND TURN LEFT TO UTRECHT INTO APPROVED TAXI RANK AND RETURN BACK USING THE
12.17	FROM MADADE COLLEGE, MAG KWASBALI TAVI STRAIGHT TO B INGAGANE ROA (MATUKUSA) RO NEWCASTLE IN	ISTRATE OFFICE. OR FROM MADADENI ERN (BETWEEN 2 AND 3), TURN LEFT MI JP GARAGE, AMAJUBA DISTRICT MUNIC DINTERSECTION. TURN RIGHT AT THE DBOT PROCEED STRAIGHT TO RAILWAY TO ARBOR PARK TOWN HOUSES, PROC ER STREET PROCEED ACROSS TERMI	VCASTLE RN LEFT INTO BEER WHOLESALE, TURN RIGHT AT ROBOT, AND PROCEED TO AMAJUBA LIBRARY, TURN RIGHT TO ROAD INTERSECTION BETWEEN SECTION 2 AND 3, TURN LEFT TO ETHODIST CHURCH, PROCEED TO SECTION 1 CLINIC, KHUZANI SHOPPING CENTRE, PROCEED IPALITY OFFICE, IKHWEZI SECTION/POLICE STATION, TURN RIGHT AT ROBOT, TURN RIGHT TO ROBOT CROSSING INGAGANE RIVER TO MATUKUSA NEW TOWNSHIP AT KEYWAY MOTORS Y STATION KARBOCHEM. TURN LEFT ENTER ROAD N11 AND RIGHT INTO ALLEN STREET TO SEED ON ALLEN STREET ENTER NEWCASTLE. TURN LEFT AT KIRKLAND STREET, TURN RIGHT NUS STREET ENTER APPROVED NEWCASTLE TAXI RANK. RETURN WITH THE SAME ROUTE TO
12.18	FROM MADADE BHEKUKUPHIW, TO KWASBALI T MUNICIPALITY ( ROBOT, ENTER TURN ENTER RI N11, TURN RIGH	A RESTAURANT, LEFT AT EHASHINI STC AVERN, TURN LEFT AT METHODIST CH DFFICE, INTO IKHWEZI SECTION, TO MA ROAD 0483 FROM UTRECHT, OSIZWEN IGHT ALLEN STREET AT KEYWAY MOTC IT AT ALLEN STREET TO NEWCASTLE, I STREET, PROCEED ACROSS TERMINU	D NEWCASTLE TSHENI AMHLOPHE TO ENVOKENI SECTION 3, TURN LEFT VODACOM CONTAINERS TO PT OS TJOHN CHURCH, TURN RIGHT TOWARDS SHOPRITE CENTRE, RIGHT AT CLINIC NO.7, URCH, TO CLINIC NO.1 AT SECTION 1 TO SECTION1, TURN LEFT AT BP GARAGE, TO AMAJUBA DADENI POLICE STATION, TURN RIGHT AT ROBOT, RIGHT AT INGAGANE INTERSECTION I TO NEWCASTLE, TURN RIGHT AT KEYWAY MOTORS TO EMABHODI, PROTECTION SERVICE IRS PROCEED STRAIGHT, INTO RAILWAY STATION, KARBOCHEM OFF-RAMP TURN LEFT ENTER PROCEED ON ALLEN STREET, TURN LEFT AT KIRKLAND STREET, TURN RIGHT AT S STREET ENTER APPROVED NEWCASTLE TAXI RANK. RETURN WITH SAME ROUTE TO
	ENTER N11, TUI	IT SAME AS ABOVE BUT AT KEYWAY MO RN RIGHT AT ALLEN STREET TO NEWC/	DTORS PROCEED STRAIGHT, TO RAILWAY STATION, TO KARBOCHEM OFF-RAMP, TURN LEFT ASTLE, PROCEED STRAIGHT INTO ARBOR PARK SUBURBS PROCEED ALONG TERMINUS ETURN SAME ROUTE TO MADADENI TOWNSHIP.

		transport		GAZETTE
2		Department:		
		Transport		
	And State	Province of KwaZulu-Natal		REGION: ALL
12.19	FROM ZENZELL FOR DEAF, TUF POLICE STATIC TOWNSHIP, AT AT ROBOT, PRC OFFICE, VIA KH MADADENI POL PROCEED STR, TEXTILE INDUS PROCEED STR, TEXTILE INDUS PROCEED STR, TEXTILE INDUS PROCEED STATIC	IN, TURN RIGHT TO INGAGANE INTERSECTION KEWAY MOTORS (MATUKUSA) ROBOT TURN DCEED. TURN LEFT AT CLINIC 3 SECTION 3 VI IUZANI SHOPPING CENTER, LEFT AT BP GARA LICE STATION ROBOT, PROCEED STRAIGHT T AIGHT, TURN AT KEWAY MOTORS INTO ASIPH TRIES OFFLOAD AND LOAD ALL AROUND TEX N LEFT AT CLINIC 3 SECTION 3 VIA KWASBALI PING CENTER, LEFT AT BP GARAGE VIA MAG IN ROBOT, PROCEED TO NEWCASTLE OR RE	DENI HOSPITÁL, TURN LEFT AT THOKOZA S O L. P. SCHOOL, TURN LEFT OR RIGHT AM, , TURN RIGHT AT THE ROBOT CROSSING RIGHT AT INTERSECTION BETWEEN 5 AND A KWASIBALI TAVERN, TURN LEFT AT MET AGE, VIA MAGISTRATE VIA AMAJUBA DISTF URN RIGHT INTO P483 ROAD TO MATUKUS IEPHE ROAD PROCEED STRAIGHT ENTER (TILE INDUSTRIES OR RETURN WITH SAME TAVERN, LEFT AT METHODIST, VIA SECTI ISTRATES OFFICE VIA AMAJUBA DISTRICT FURN WITH SAME ROUTE TO APPROVED C	AJUBA COLLEGE, VIA MAGISTRATE OFFICE, VIA INGAGANE RIVER, VIA MATUKUSA NEW 2 TOWARDS BEER WHOLESALE, TURN LEFT HODIST, VIA SECTION I, VIA AMAJUBA DISTRICT NOT, VIA IKHWEZI SECTION, TURN RIGHT AT IA NEW SETTLEMENT (PICK AND DROP) ALBERT WESSELS DRIVE TO NEWCASTLE : ROUTE TO MADADENI APPROVED TAXI RANK. ON 1, VIA AMAJUBA DISTRICT OFFICE, VIA VIA IKHWEZI SECTION, RIGHT AT MADADENI
12.20	FROM BREWEF TURN RIGHT AC STRAIGHT, TUF ROAD INTERSE VIA AMAJUBA T OFFICE PROCE VIA RAILWAY S TOWN HOUSES	RN LEFT ZENZELE SHOPPING CENTER AT SEC CTION SHORT HOMES. VIA CRIPPLE CENTRE ECHNOLOGY CENTRE, LEFT ENTER ROAD FF	WAMSIMANGO), TURN LEFT AT BREWERY RIGHT AT KWADLAMINI CORNER HOUSE E TION 5, PROCEED BETWEEN SECTIONS AT VIA EDUCATION (OFFICE CIRCUIT OFFICE OM OLD KZT DEPOT, BEER WHOLESALER UKUSA NEW TOWNSHIP. AT KEWAY MOTO AD N11 AND RETURN RIGHT INTO ALLEN S ASTLE, TURN LEFT AT KIRKLAND STREET,	SETWEEN HOSPITAL AND SECTION 6, PROCEED ND MADADENI HOSPITAL. TURN RIGHT AT NOAD BETWEEN SECTION 5 OPENING VELD, VIA AMAJUBA COLLEGE, VIA MAGISTRATE RS (MATUKUSA) ROBOT PROCEED STRAIGHT STREET TO NEWCASTLE, VIA ARBOR PARK TURN RIGHT AT VOORTREKKER STREET,
12.21	2202BR2202BR	00057620 - MADADENI (JOBSTOWN / EMASON	DEZA) TO MADADENI	
	PRIMARY SCHO VIA ISCOR HOS PROCEED STR, MASONDEZA. A CLINIC, TURN F SECTION 1 TAX TURN LEFT PRO MADADENI CHE	DOL, PROCEED ACROSS THEKU RIVIA MASKR STEL (INGQAYI HOSTEL) PROCEED STRAIGHT AIGHT TURN LEFT SHOPRITE CHECKERS ENT ALTERNAIVE ROUTE FROM KWAMDLALOSE CO RIGHT AT ROAD INTERSECTION PROCEED STI I RANK VIA EKHUZANI, VIA EMBONGOLWENI, OCEED STRAIGHT ENTER MAGISTRATE AND V ECKERS.	AAL PRÓCEED STRAIGHT, ENTER SECTION TURN LEFT AT EMATSHENI AMHLOPHE, TI ER CHECKERS APPROVED TAXI RANK OFF DRNER HOUSE PROCEED STRAIGHT VIA C RAIGHT VIA KWASIBALI TURN LEFT AT MET VIA BP GARAGE, VIA IKHWEZI SECTION, VI NELFARE OFFICE PARKING AND LOAD / OF	HECKERS SHOPPING CENTER, VIA SECTION 3 "HODIST CHURCH PROCEED STRAIGHT VIA A MADADENI POLICE STATION AT THE ROBOT
12.22	2202BR2202BR	00057621 - MADADENI TO MADADENI (SIBHAS	HA KILBARCHAN)	
		STLE TAXI RANK, TURN LEFT INTO TERMINUS HT AT ALLEN STREET.	STREET, TURN RIGHT AT VOORTREKKER	STREET, TURN LEFT AT KIRKLAND STREET,
	ALTERNATIVE.			
	HOSPITAL NEW VILLAGE RETUR INGAGANE ROA PROCEED STRA	ICASTLE PRISON TURN RIGHT INTO ALLEN ST	REET, PROCEED TURN RIGHT INTON11 LA BARCHEN VILLAGE, TURN LEFT AT 4TH AV RETURN SAME ROUTE TURN LEFT, AT BUT	YENUE RETURN SAME ROUTE TURN LEFT INTO HELEZI STREET VIA OLD POWERSTATION.
	ALTERNATIVE.			
	STREET, PROC HOSPITAL STRI ROAD TO MADA PROCEED STRI APPROVED TAX	NEWCASTLE TAXI RANK PROCEED ACROSS T IEED STRAIGHT TURN LEFT AT SUTHERLAND EET PROCEED STRAIGHT TURN RIGHT ALLEN ADENI, OSIZWENI AND UTHECHT, TURN RIGHT AIGHT ENTER VEZIBUHLE SETTLEMENT (KNO KI RANK. ALTERNATIVE TO ROUTE 11TURN RI	STREET VIA PICK Ń PAY SHOPPING CENTE I STREET VIA ARBOR PARK SUBURB, TURN I KARBOCHEM VIA KARBOCHEM PROCEEL WN AS EMPONGPONGWENI) RETURN WITI	ER VIA TECHNIKON SA. TURN LEFT AT I LEFT ENTER N11 TURN RIGHT INTO P483 O STRAIGHT VIA ROY POINT CEMETERY, H THE SAME ROUTE TO NEWCASTLE
12.23	FROM MADADE MUNICIPALITY ( METHODIST CH AT KWAMABOY CLINIC, AND PP ZENZELE SHOP LEFT AT AMAZU ENTERPRISE, T UTRECHT VIA N STRAIGHT VIA RESTAURANT / POST OFFICE ( VIA LONG HOM DEPOT. ON THE VILAKAZI CORN	OFFICES. TURN RIGHT AT BP GARAGE PROCI 1/URCH. SECTIONS 1 PROCEED STRAIGHT AT 7A. VIA EHASHINI STOP. VIA ST HOHN CHURCH ROCEED VIA MADADENI LIBRARY, VIA BEER W PPING CENTER, TURN RIGHT AND TURN LEFT JLU HIGH SCHOOL, TURN RIGHT AT ROAD INT FURN RIGHT AT MADADENI BREWERY VIA MO NINE MILE STOP, VIA BLAAUBOSCH AREA, TUY QHUBIMFUNDO S. P. SCHOOL AND VIA XOLAN AND HLANGANANI SHOPPING CENTRE, PROC	EED STRAIGHT VIA IMBONGOLWENI CHUR; FOUR WAY STOP ON ROAD BETWEEN RIVI 1, TURN RIGHT AT CHECKERS SHOPPING ( HOLESALE DEPORT, VIA MAZIBUYE TESTII VIA MADADENI HOSPITAL ROAD BETWEEN ERSECTION (ROAD BETWEEN SECTION 6. YOMUHLE TAXI RANK, TURN LEFT AT THE I AN RIGHT AT EMPANGENI, TURN LEFT ENT II HIGH SCHOOL. TURN RIGHT AT KWAMAS EED STRAIGHT, TURN RIGHT AT ROAD INT PROCEED STRAIGHT TO TOP TANK, TURN IENI SECTION, VIA KWA BOB SHOPPING CE NTRE, TURN RIGHT VIA KWAMAKHANYA SI ATION OSIZWENI, AND TURN RIGHT AT T.	ERSIDE HOUSES AND SECTION 3 TURN RIGHT DENTER VIA CLINIC SECTION 3, TURN LEFT AT NG STATION. PROCEED STRAIGHT, AT I SECTION 6 AND MADADENI HOSPITAL, TURN AND SECTION7), VIA MADODA SHOPPING ROBOT ENTER ROAD TO OSIZWENI AND ER OSIZWENI TOWNSHIP (SOUTH), PROCEED IHU STOP. TURN LEFT AT MPHAZIMA ERSECTION VIA OSIZWENI BUSINESS ARE, VIA I LEFT KWAMBHOKO (SAND SUPPLY DEPORT) ENTRE, AND MASKOPHASINI, TURN LEFT AT HOPPING CENTER, TURN RIGHT AT KWA / LIQUOR STORE. PROCEED STRAIGHT VIA
12.24		00057623 - NEWCASTLE TO NEWCASTLE (IMPO	,	
	STREET, VIA PI PROCEED VIA O CHEMSFORD R CHEMPSFORD SAME ROAD R	CALTEX GARAGE (PETROL), VIA RICHVIEW CIV ROAD, VIA FARMERS ASSOCIATION AUCTION \$	AIGHT VIA CAPRICÓRNA HOTEL, ENTER B VIC HALL, VIA BABS SCRAP YARD, VIA NCA SALE, TURN RIGHT TO ROAD D502 TO EKUS ID DAM, TURN RIGHT INTO ROAD R621 TO I VATER WORKS. RETURN WITH THE SAME F	OUNDARY STREET AT LENOXTON TOWNSHIP, NDU COMBINED SCHOOL, TURN LEFT AT SENI YOUTH DEVELOPMENT CENTRE, ENTER BAHLOKAZI HIGH SCHOOL. RETURN WITH THE ROUTE FROM GIJIMA SCHOOL R621, TURN

		transport	GAZETTE
22		Department:	
		Transport <b>Province of KwaZulu-Natal</b>	REGION: ALL
	States		
12.25		0057624 - MADADENI TO NEWCASTLE	
	RIGHT ENGULU LEFT AT LOKOT INTERSECTION AT EVETHU MO CENTRE ENTEF CRIPPLE CENTI MAGISTRATES MATUKUSA NEV EMABHODINI PI VIA KADBRO VE PROCEED STR/ TURN LEFT AT RANK. RETURN	BENI OR KUSAKUSA ENTER M-SECTION 7 'HWAYO BRICK & TILE SUPPLY, TURN RIG , ENTER ROAD BETWEEN SECTION 7 (LO A TORS SPARES. PROCEED STRAIGHT ON I R ROAD BETWEEN SECTION 5 MADADENI I RE, VIA CIRCUIT OFFICE, VIA AMAJUBA TE OFFICE, VIA MADADENI POLICE STATION N SETTLEMENT, TURN RIGHT KEYWAY RC ROCEED STRAIGHT VIA ENGINE GARAGE, HICLE TESTING ENTER HARDWICK STREI AIGHT, TURN LEFT KINGS HOTEL ENTER H KIRKLAND STREET, TURN RIGHT AT VOOF SAME ROUTE TO P1 SECTION7.	KHULUKHULU SUPERMARKET, TURN LEFT AT THE CORNER PROCEED STRAIGHT, TURN VIA EYAKHO SHOPPING COMPLEX PROCEED STRAIGHT VIA EKHAMDUZE STORE, TURN TAT EKHAMDUZELIQUOR STORE ENTER L SECTION PROCEED, STRAIGHT TURN RIGHT, AT ND SECTION 6, TURN LEFT PROCEED STRAIGHT, VIA AMAZULU HIGH SCHOOL, TURN LEFT OAD BETWEEN MADADENI HOSPITAL AND SECTION 6, TURN LEFT AT ZENZELE SHOPPING IOSPITAL, PROCEED STRAIGHT TURN RIGHT ENTER ROAD SECTION 5 AND OPEN VELD, VIA CHNOLOGY CENTRE PROCEED STRAIGHT TURN LEFT, VIA AMAJUBA COLLEGE, VIA PROCEED STRAIGHT ACROSS ROBOT, TURN RIGHT ON P483 ROAD, TO NEWCASTLE, VIA PROCEED STRAIGHT ACROSS ROBOT, TURN RIGHT ON P483 ROAD, TO NEWCASTLE, VIA PROCEED STRAIGHT ACROSS 4 WAY STOP TURN RIGHT AT ROBOT INTO FARADAY STREET, T, TURN OR PROCEED STRAIGHT, VIA VLAM CRESCENT TURN RIGHT AT HARDWICK STREET, T, TURN OR PROCEED STRAIGHT, TURN LEFT. ALLEN STREET PROCEED STRAIGHT, TREKKER STREET PROCEED STRAIGHT TERMINUS ENTER APPROVED NEWCASTLE TAXI
12.26	FROM APPROV KIRKLAND STRI INTO P483 ROA BLOOD RIVER F	EET, TURN RIGHT AT ALLEN STREET PRO D VIA OSIZWENI TO UTRECHT, TURN RIGH PROCEED STRAIGHT ACROSS R33 ROAD B	STRAIGHT ACROSS TERMINUS STREET INTO VOORTREKKER STREET, TURN LEFT AT CEED STRAIGHT, VIA ARBOR PARK SUBURB. TURN LEFT ENTER N11 ROAD, TURN RIGHT IT AT UTRECHT ROAD INTERSECTION ENTER ROAD R34 ROAD. PROCEED STRAIGHT AT INTER P54 ROAD TO NQUTHU, TURN LEFT AT KWAGRACE SHOPPING CENTRE PROCEED TO MONDLO TAXI RANK. RETURN SAME ROUTE TO NEWCASTLE.
12.27	FROM APPROV KIRKLAND STRI RIGHT INTO P48	EET, TURN RIGHT AT ALLEN STREET PRO 33 ROAD VIA OSIZWENI ROAD TO UTRECH R CROSSROAD PROCEED ACROSS R33 F	STRAIGHT ACROSS TERMINUS STREET INTO VOORTREKKER STREET, TURN LEFT AT CEED STRAIGHT, VIA ARBOR PARK SUBURB, TURN LEFT ENTER N11 ROAD THEN TURN T, TURN RIGHT AT UTRECHT ROAD INTERSECTION ENTER R34 ROAD. PROCEED STRAIGHT OAD ENTER P54 ROAD TO NQUTHU APPROVED TAXI RANK DESTINATION, RETURN SAME
12.28	FROM NEWCAS KIRKLAND STRI STRAIGHT, TUF STRAIGHT, TUF PROCEED STRA	EET, TURN RIGHT AT ALLEN STREET PRO RN RIGHT INTO P483 VIA OSIZWENI TO UTF RN LEFT AT BLOOD RIVER ENTER R33 ROA	URG NOS TERMINUS STREET INTO VOORTREKKER STREET PROCEED STRAIGHT, TURN LEFT AT SEED STRAIGHT VIA ARBOR PARK SUBURB, TURN LEFT ENTER N11 ROAD PROCEED NECHT, TURN RIGHT AT UTRECHT ROAD INTERSECTION ENTER R34 ROAD PROCEED D AND R34 PROCEED STRAIGHT TO VRYHEID, TURN LEFT AT STILWATER BP GARAGE BURG TURN RIGHT AT KRUGER STREET PROCEED STRAIGHT ENTER PAULPIETERSBURG
12.29	STRAIGHT, TUF N11 ROAD PRO ROAD PROCEE BP GARAGE PR	IN LEFT AT KIRKLAND STREET, TURN RIGI CEED STRAIGHT, TURN RIGHT INTO P483 D STRAIGHT, TURN LEFT AT BLOOD RIVEF	PROCEED STRAIGHT ACROSS TERMINUS STREET INTO VOORTHEEKKER STREET PROCEED IT AT ALLEN STREET PROCEED STRAIGHT VIA ARBOR PARK SUBURB, TURN LEFT ENTER VIA OSIZWENI TO UTRECHT, TURN RIGHT AT UTRECHT ROAD INTERSECTION ENTER R34 I ENTER R33 ROAD AND R34 PROCEED STRAIGHT TO VRYHEID, TURN LEFT AT STILWATER AULPIETERSBURG TURN RIGHT AT KRUGER STREET PROCEED STRAIGHT ENTER O NEWCASTLE.
12.30	FROM NEWCAS (MAIN STREET) OSIZWENI, UTR INTERSECTION PROCEED ON F	PROCEED STRAIGHT TO ARBOR PARK SU ECHT TURN RIGHT AT UTRECHT ROAD IN ENTER R33 AND R34 PROCEED STRAIGH 134 TO BHEKZULU TOWNSHIP ENTER R69	OSS TERMINUS STREET TURN LEFT AT KIRKLAND STREET TURN RIGHT AT ALLEN STREET IBURB TURN LEFT ENTER N11 ROAD, PROCEED STRAIGHT TURN RIGHT INTO R483 TO TERSECTION ENTER R34 ROAD PROCEED STRAIGHT TURN LEFT AT BLOODRIVER ROAD T TO STILWATER BP GARAGE TURN RIGHT AT CROSS ROAD BEFORE REACHING VRYHEID ROAD TO LOUWSBURG TURN LEFT AT ROAD INTERSECTION ENTER R66 ROAD TO MAGUDU, PONGOLA TAXI RANK RETURN SAME ROUTE TO NEWCASTLE.
12.31	FROM NEWCAS ALLEN STREET R621 ROAD TO	PROCEED STRAIGHT TO ARBOR PARK S	T, TURN LEFT AT VOORTBEKKER STREET TURN LEFT KIRKLAND STREET, TURN RIGHT INTO JBURB, TURN RIGHT INTO N11 ROAD PROCEED STRAIGHT TO BALLENGICH TURN LEFT INTO GHT TURN RIGHT ENTER DANNHAUSER TOWN TURN LEFT TO DANNHAUSER APPROVED
12.32	2202BR2100F50	0057611 - MADADENI TO NEWCASTLE	
	RIVERSIDE HOU SECTION 1 RAN PROCEED STR/ STATION MADA STATION MATU LEFT ENTER RC ENTER NEWCA	JSING AT FOUR WAY STOP PROCEED STF IK PROCEED STRAIGHT, TURN LEFT AT KV AIGHT, TURN RIGHT EMBONGOLWENI CHL DENI AT ROBOT, TURN RIGHT TO INGAGA KUSA NEW TOWNSHIP AT KEYWAY MOTO JAD N11 AND TURN RIGHT INTO ALLEN ST	HOUSING AND THE RIVERSIDE PROCEED STRAIGHT ON ROAD BETWEEN SECTION 3 AND AIGHT VIA METHODIST CHURCH VIA SECTION 1 CLINIC AND TAXI RANK, TURN RIGHT AT VAMAVUSO CORNER HOUSE PROCEED STRAIGHT, TURN LEFT AT LUTHERAN CHURCH RCH, VIA BP GARAGE, VIA AMAJUBA DISTRICT OFFICE IKHWEZI SECTION AND VIA SAPS NE INTERSECTION, TURN RIGHT AT THE ROBOT CROSSING INGAGANE RIVER VIA RAILWAY RS (MATUKUSA) ROBOT PROCEED STRAIGHT VIA RAILWAY STATION KARBOCHEM, TURN REET TO NEWCASTLE, VIA ARBOR PARK TOWN HOUSES, PROCEED ON ALLEN STREET 'URN RIGHT AT VOORTREKKER STREET PROCEED STRAIGHT ACROSS TERMINUS STREET 'NI TOWNSHIP.
	OR		
	ENGINEERING I KARDBRO TEST TURN RIGHT AT RIGHT INTO VO	NDUSTRY. PROCEED STRAIGHT VIA ENGI FING STATION, TURN RIGHT ENTER HARD F BP GARAGE AND BRAD LOWS FURNISHE	WESSELS ROAD VIA EMABHODINI NEWCASTLE TEXTILE INDUSTRIES AND HEAVY NE GARAGE. VIA FOUR WAY STOP PROCEED STRAIGHT, TURN RIGHT AT ROBOT VIA WICK STREET, TURN LEFT AT KINGS HOTEL INTO HARDING STREET PROCEED STRAIGHT, RS, INTO ALLEN STREET PROCEED STRAIGHT, TURN LEFT AT KIRKLAND STREET, TURN T ACROSS TERMINUS STREET ENTER NEWCASTLE APPROVED TAXI RANK. RETURN WITH

2		transport         Department:         Transport         Province of KwaZulu-Natal		GAZETTE LGKZNG49-2023-MAR REGION: ALL	
)	Application Nun	<b>ber:</b> APP0151773	2)	Gazette Number: LGKZNG49-2023-MAR	
5)	Applicant: SD M ID NO. 71010355 Association: UM		4)	Applicant Address: P.O BOX 83 UMZUMBE 4225	
5)	Existing Licence ID NO. NOT APP	Holder: NOT APPLICABLE	6)	Existing Licence Holder Address: NOT APPLICABLE	
')	Type of applicat	ion: NEW OPERATING LICENCE	8)	Operating Licence Number: NOTAVAILABLE	
, ))	Vehicle Type: M	INIBUS	10)	1 X 15 (SEATED) + 0 (STANDING)	
1)	Region: UGU-OG	GWINI			
2.1	22063U22063V00	165427 - UMZUMBE TO HIBBERDENE	'		
	MORRISION, MSV DROP PASSENG	E TAXI RANK TO ALL VILLAGES WITHIN UMZUME VILILI,PEAK,STORE,ODEKE,MAGOG,QWABE,MA ERS AND EXIST TO DIFFERENT DESTINATION.F	HLAHLANE, KWAMDA PROCEED WITH D150	ILLAGES: KWAHLONGWA FAIRVIEW, KA,TRIBIAL COURT,COMMUNITY HALL,KWAMADLALA, PIC PASSING FAIRVIEW MISSION, TURN LEFT JOINING M4 TO SENGERS AND RETURN TO UMZUMBE RANK IN REVERSE	DURBA
2.2	22063U22066V10	165435 - UMZUMBE TO UMZINTO			
	MSWILILI,PEAK, PASSENGERS A STRAIGHT WITH PROCEED WITH	E TAXI RANK TO ALL VILLAGES WITHIN UMZUME STORE,ODEKE,MAGOG,QWABE,MAHLAHLANE,K ND EXIST TO DIFFERENT DESTINATION.PROC R102 TURN RIGHT JOINING FREEWAY N2 NOR	(WAAMDAKA,TRIBIAL ED WITHIN D150 PAS TH,TURN LEFT UMZIN	ILLAGES: KWAHLONGWA FAIRVIEW, MORRISION, COURT,COMMUNITY HALL,KWAMADLALA, PICK AND DRC SING FAIRVIEW MISSION TURN LEFT JOINING R102 PROC ITO NORTH R612,TURN LEFT INTO R612. UMZINTO NRTH TO MAIN ROAD, RIGHT INTO UMZINTO TAXI RANK DROP C	CEED
2.3	22063U22067A00	165443 - UMZUMBE TO PORT SHEPSTONE			
	MSWILILI,PEAK,S PASSENGERS A	E TAXI RANK TO ALL VILLAGES WITHIN UMZUME STORE,ODEKE,MAGOG,QWABE,MAHLAHLANE,K	WAAMDAKA, TRIBIAL ED WITH D150 PASSI	ILLAGES: KWAHLONGWA FAIRVIEW, MORRISION, COURT,COMMUNITY HALL,KWAMADLALA, PICK AND DRC ING FAIRVIEW MISSION TURN RIGHT JOINING R102 PROC NK OFF LOAD AND BACK TO UMZUMBE.	)P EED
2.4		165445 - UMZUMBE TO PORT SHEPSTONE			
	MSWILILI,PEAK,S PASSENGERS A	E TAXI RANK TO ALL VILLAGES WITHIN UMZUME STORE,ODEKE,MAGOG,QWABE,MAHLAHLANE,K ND EXIST TO DIFFERENT DESTINATION.QWABE ONES DRIFT CROSS UMZIMKHULU BRIDGE TUP	WAAMDAKA, TRIBIAL PROCEED WITH D19	ILLAGES: KWAHLONGWA FAIRVIEW, MORRISION, COURT,COMMUNITY HALL,KWAMADLALA, PICK AND DRC 35 PASS ASSISI CLINIC STRAIGHT TO OSHABENI AND TAK IILL ROAD AND JOIN NELSON MANDELA DRIVE AND PROC	E RIGH
2.5	22063U22067A00	165459 - UMZUMBE QWABE TO PORT SHEPSTO	DNE		
	KWAHLONGWA HALL, KWAMADL PROCEED LOUIS	E,QWABE TO PORT SHEPSTONEFROM UMZUME FAIRVIEW, MORRISION, MSWILILI,PEAK,STORE, ALA, PICK AND DROP PASSENGERS AND EXIST	ODEKE,MAGOG,QWA TO DIFFERENT DES O BATSTONES DRIFT	. VILLAGES WITHIN UMZUMBE, NAMES OF THE VILLAGES: NBE,MAHLAHLANE,KWAAMDAKA,TRIBIAL COURT,COMMUN TINATION.PROCEED WITH D195 RIGHT TO LOISIANA ROA FROAD UMZIMKHULU BRIDGE LEFT TO SUGARMILL ROAD	NITY D
2.6	22063U2206LS10	165425 - UMZUMBE TO DURBAN			
	MSWILILI,PEAK, PASSENGERS A R102 TURN RIGH	E TAXI RANK TO ALL VILLAGES WITHIN UMZUME STORE,ODEKE,MAGOG,QWABE,MAHLAHLANE,K ND EXIST TO DIFFERENT DESTINATION.PROCE	(WAAMDAKA,TRIBIAL ED TO D150 PASSING KIT 51 JOINING M4 TO	ILLAGES: KWAHLONGWA FAIRVIEW, MORRISION, COURT,COMMUNITY HALL,KWAMADLALA, PICK AND DRC 3 FAIRVIEW MISSION,TURN LEFT JOINING R102 PROCEEL 9 DURBAN PROCEED STRAIGHT INTO BROOK STREET RA 70ER.	) WITH
2.7		165446 - UMZUMBE TO DURBAN AND WEMA			
	VILLAGES: KWAI COURT,COMMU LOISIANA ROAD	E JOINING FREEWAY TO DURBAN AND WEMAFF HLONGWA FAIRVIEW, MORRISION, MSWILILI,PE NITY HALL,KWAMADLALA, PICK AND DROP PAS	AK,STORE,ODEKE,M SENGERS AND EXIST N LEFT, IMMEDIATE I	RANK TO ALL VILLAGES WITHIN UMZUMBE, NAMES OF TH AGOG,QWABE,MAHLAHLANE,KWAAMDAKA,TRIBIAL I TO DIFFERENT DESTINATION.PROCEED WITH D195, RIG LEFT INTO FREEWAY N2 NORTH PASS TOLLGATE CALLEE BRAN AND WEMA.	ант
2.8		165434 - UMZUMBE TO MAGISTRATE COURT			
	MSWILILI,PEAK,S PASSENGERS A	E TAXI RANK TO ALL VILLAGES WITHIN UMZUME STORE,ODEKE,MAGOG,QWABE,MAHLAHLANE,K	WAAMDAKA, TRIBIAL ED WITH D150, PASSI	ILLAGES: KWAHLONGWA FAIRVIEW, MORRISION, COURT,COMMUNITY HALL,KWAMADLALA, PICK AND DRC ING FAIRIEW MISSION TURN LEFT JOINING R102,ISIPHOFI RSE TO UMZUMBE.	
2.9	22063U220B5700	165444 - UMZUMBE TO WEMA			
	MSWILILI,PEAK,S PASSENGERS A	E TAXI RANK TO ALL VILLAGES WITHIN UMZUME STORE,ODEKE,MAGOG,QWABE,MAHLAHLANE,K	WAAMDAKA, TRIBIAL ED WITH D150 PASSI	ILLAGES: KWAHLONGWA FAIRVIEW, MORRISION, COURT,COMMUNITY HALL,KWAMADLALA, PICK AND DRC ING FAIRVIEW MISSION TURN LEFT JOINING R102 PROCE	ED WIT

		<b>transport</b> Department: Transport Province of KwaZulu-Natal		<b>GAZETTE</b> LGKZNG49-2023-MAR REGION: ALL
1)	Application Nun	nber: APP0151774	2)	Gazette Number: LGKZNG49-2023-MAR
3)	Applicant: JM D ID NO. 63010659 Association: MH		4)	Applicant Address: P.O BOX 4245 LADYSMITH 3370
5)	Existing Licence ID NO. NOT APP	• Holder: NOT APPLICABLE LICABLE	6)	Existing Licence Holder Address: NOT APPLICABLE
7)	Type of applicat	ion: NEW OPERATING LICENCE	8)	Operating Licence Number: NOTAVAILABLE
9)	Vehicle Type: M	INIBUS	10)	1 X 15 (SEATED) + 0 (STANDING)
11)	Region: UTHUK	ELA		
12.1	FROM MHLUMA HLONYANA, STF SCHOOL, LADYS NHLALAKAHLE N ROAD, TURN LE STREET, INTO G CONVENT STRE	IAIGHT TO WEENEN TAXI RANK (ONLY DROPPING OF PAS MITH ROAD, TURN LEFT EZINKANTOLO, KWA SHEZI RESI AISSION, BACK TO LADYSMITH ROAD, TURN RIGHT MAH FT TO HELPMEKAAR ROAD, TURN LEFT TO N11 TO SHEPS ROUP, BACK TO HYDE STREET AND FAIRDOUGH STREE T (DROP OFF), TURN RIGHT TO MURCHISON STREET, TL	SENGERS DENTS, FR ILABATHIN STONE RO T, TURN LI JRN LEFT	MHLONGAMVULA, LUDIMBI PRIMARY SCHOOL, TURN LEFT ALLOWED ) KWAMANKANDANE, TO NTOKOZWENI PRIMARY ROM EZINKANTOLO BACK TO LADYSMITH ROAD, TURN RIGHT I RESIDENTS NEAR HADEBE RESIDENTS, BACK TO LADYSMITH AD, TURN LEFT TO FAIRDOUGH STREET TURN RIGHT TO HYDE FFT TO EGERTON DRIVE, TURN RIGHT TO DIAMANA STREET, TO ALEXANDRA STREET, TURN RIGHT TO LYLLE STREET, TO D INTO ILLING ROAD TAXI RANK AND RETURN ALONG THE SAME

		transport		GAZETTE
Q		Department:		LGKZNG49-2023-MAR
4		Transport Province of KwaZulu-Natal		REGION: ALL
	Star			
1)	••	ber: APP0151783	2)	Gazette Number: LGKZNG49-2023-MAR
3)	Applicant: LN M/ ID NO. 83070759 Association: MA		4)	Applicant Address: P.O BOX 141309 MADADENI 2951
5)	Existing Licence ID NO. 63031406	Holder: CS MABELE 80085	6)	Existing Licence Holder Address: MADADENI 2951
7)	Type of applicati	on: DECEASED TRANSFER AND NEW OPERATING	8)	Operating Licence Number: 255196
9)	Vehicle Type: MI		10)	1 X 9-16 (SEATED) + 0 (STANDING)
11)	Region: AMAJUE	BA		
12.1	2100F521004P10	057664 - NEWCASTLE TO DUNDEE.		
	STREET, TURN F	UTTERNSPRUT TURN LEFT TO DUNDEE ENTER LANDMAN S	I PROCÉ	ENTER VOORTREKKER STREET TURN LEFT TO KIRKLAND ED STRAIGHT TURN LEFT TO R621 VIA NDH ENTER PROCEED TURN LEFT ENTER DUNDEE APPROVED TAXI RANK RETURN WITH
12.2	FROM MADADEN VOORTREKKER LEFT INTO N11 F INTERSECTION E BP GARAGE ON STRAIGHT VIA M	OAD PROCEED STRAIGHT TURN RIGHT TO P483 ROAD VIA ENTER R34 ROAD PROCEED STRAIGHT TURN LEFT AT BLOO ROAD TO VRYHEID, TURN RIGHT AT CROSS ROADS BEFOR	T ALLEN BLAAUE ODRIVEF E ENTEF CEED S	STREET PROCEED STRAIGHT VIA ARBOR PARK SUBURB, TURN NOSCH OSIZWENI TO UTRECHT, TURN RIGHT AT UTRECHT ROAD R ENTER R33 ROAD AND R34 PROCEED STRAIGHT VIA STILWATER RING VRYHEID PROCEED ON R34 ROAD VIA VRYHEID PROCEED TRAIGHT ON R34 ENTER EMPANGENI MAIN ROAD TURN RIGHT AT
12.3	FROM NEWCAST			ENTER VOORTREKKER STREET TURN LEFT AT KIRKLAND STREET, T, TURN LEFT ENTER LADYSMITH APPROVED TAXI RANK RETURN
12.4	2100F52202BQ00	057662 - NEWCASTLE TO NORMANDEEN		
	LENNOXTON WIT	LE TAXI RANK EXIT WITH TERMINUS STREET TURN LEFT W H ROAD P39 TO NORMANDIEN PICK AND DROP RETURNIN		
12.5	FROM NEWCAST	N11. TURN LEFT TO HELPMEKKAR. TURN TO PETERS ROAD	D. TURN	LEFT TO KIRKLAND STREET, TURN RIGHT ENTER ALLEN STREET, RIGHT TO COLENSE ROAD, TURN LEFT TO R103, ENTER RT TAXI RANK. RETURN WITH THE SAME ROUTE TO NEWCASTLE.
12.6	FROM NEWCAST STREET, TURN F INDUSTRIAL, TUR		FT TO HI	
12.7	FROM NEWCAST KIRKLAND STRE PETERS ROAD, 1	ET, TURN RIGHT ENTER ALLEN STREET PROCEED STRAIGH TURN RIGHT TO COLENSO ROAD, TURN LEFT TO R103, TUR THT TO MNGENI ROAD ENTER APPROVED DURBAN TAXI RA	HT, TURÍ	TURN RIGHT AT VOORTREKKER STREET, TURN LEFT INTO N RIGHT TO N11, TURN LEFT TO HELPMEKKAR, TURN RIGHT TO TO N3, TURN LEFT TO ALICE STREET, TURN LEFT TO ALBERT NER OF UMNGENI ROAD AND OSBORN ROAD. RETURN WITH THE
12.8	MADADENI TO SI FROM MADADEN UTRECHT, TURN RIVER ENTER R3 STRAIGHT VIA BI ENTER R618 R0/	RIGHT AT UTRECHT ROAD INTERSECTION ENTER R34 RO/ 3 AND R34 TO VRYHEID PROCEED STRAIGHT AT CROSS R4 HEKUZULU TOWNSHIP ENTER R69 ROAD LOUWSBURG, PR4	AD PROC OADS BE OCEED S	LEFT ROAD INTERSECTION ENTER P483 ROAD, VIA OSIZWENI TO SEED STRAIGHT VIA NHLAZADELO SCHOOL, TURN LEFT AT BLOOD FFORE REACHING VRYHEID ON REACHING R34 ROAD PROCEED STRAIGHT VIA DRIEFONTEIN, VIA CORONATION, TURN RIGHT OWN PROCEED STRAIGHT ENTER NONGOMA TAXI RANK, RETURN
12.9	FROM APPROVE KIRKLAND STRE RIGHT INTO P483	ET, TURN RIGHT AT ALLEN STREET PROCEED STRAIGHT, V 3 ROAD VIA OSIZWENI ROAD TO UTRECHT, TURN RIGHT AT 3 CROSSROAD PROCEED ACROSS R33 ROAD ENTER P54 R	IA ARBC	NUS STREET INTO VOORTREKKER STREET, TURN LEFT AT OR PARK SUBURB, TURN LEFT ENTER N11 ROAD THEN TURN HT ROAD INTERSECTION ENTER R34 ROAD. PROCEED STRAIGHT NQUTHU APPROVED TAXI RANK DESTINATION, RETURN SAME
12.10	FROM APPROVE KIRKLAND STREI INTO P483 ROAD BLOOD RIVER PF	ET, TURN RIGHT AT ALLEN STREET PROCEED STRAIGHT, V VIA OSIZWENI TO UTRECHT, TURN RIGHT AT UTRECHT RO	/IA ARBC DAD INTE TO NQUT	NUS STREET INTO VOORTREKKER STREET, TURN LEFT AT DR PARK SUBURB. TURN LEFT ENTER N11 ROAD, TURN RIGHT ERSECTION ENTER ROAD R34 ROAD. PROCEED STRAIGHT AT HU, TURN LEFT AT KWAGRACE SHOPPING CENTRE PROCEED ETURN SAME ROUTE TO NEWCASTLE.
12.11	FROM NEWCAST ACROSS TERMIN PROCEED STRAI TURN LEFT AT C	IUS STREET, INTO VOORTREKKER STREET, TURN LEFT AT GHT VIA ARBOR PARK SUBURBS, TURN LEFT ENTER N11 F	KIRKLAN ROAD PR IE SAME	M NEWCASTLE TAXI RANK IN NEWCASTLE PROCEED STRAIGHT ND STREET, TURN RIGHT AT ALLAN STREET (MAIN STREET) OCEED STRAIGHT, TURN RIGHT INTO P483 PROCEED STRAIGHT ROAD TO CAVERN ROBOT, TURN LEFT AT ROBOT, ENTER P483 N ENTER R34 ROAD PROCEED.
12.12	2100F571005R10	057656 - NEWCASTLE TO FRANKFORT		
	AND TURN LEFT		34 ENTER	TO 34 KIRKLAND STREET AND TURN LEFT TO 31 ALLEN STREET R WITH BACK STREET FRANKFORT WITH RIGHT AND TURN RIGHT IN USING THE SAME ROUTE.

		<b>transport</b> Department: Transport Province of KwaZulu-Natal	GAZETTE LGKZNG49-2023-MAR REGION: ALL
12.13	FROM NEWCAS KIRKLAND STRE STRAIGHT, TUR STRAIGHT, TUR PROCEED STRA	ET, TURN RIGHT AT ALLEN STREET PRO N RIGHT INTO P483 VIA OSIZWENI TO UT N LEFT AT BLOOD RIVER ENTER R33 RO	BURG ROSS TERMINUS STREET INTO VOORTREKKER STREET PROCEED STRAIGHT, TURN LEFT AT OCED STRAIGHT VIA ARBOR PARK SUBURB, TURN LEFT ENTER N11 ROAD PROCEED RECHT, TURN RIGHT AT UTRECHT ROAD INTERSECTION ENTER R34 ROAD PROCEED AD AND R34 PROCEED STRAIGHT TO VRYHEID, TURN LEFT AT STILWATER BP GARAGE SBURG TURN RIGHT AT KRUGER STREET PROCEED STRAIGHT ENTER PAULPIETERSBURG
12.14	FROM KWAHOF RIVERSIDE HOU SECTION 1 RAN PROCEED STRA STATION MADAI STATION MATUI LEFT ENTER RC ENTER NEWCAS	ISING AT FOUR WAY STOP PROCEED ST K PROCEED STRAIGHT, TURN LEFT AT K IGHT, TURN RIGHT EMBONGOLWENI CH DENI AT ROBOT, TURN RIGHT TO INGAG, (USA NEW TOWNSHIP AT KEYWAY MOT JAD N11 AND TURN RIGHT INTO ALLEN S	T HOUSING AND THE RIVERSIDE PROCEED STRAIGHT ON ROAD BETWEEN SECTION 3 AND RAIGHT VIA METHODIST CHURCH VIA SECTION 1 CLINIC AND TAXI RANK, TURN RIGHT AT WAMAVUSO CORNER HOUSE PROCEED STRAIGHT, TURN LEFT AT LUTHERAN CHURCH URCH, VIA BP GARAGE, VIA AMAJUBA DISTRICT OFFICE IKHWEZI SECTION AND VIA SAPS ANE INTERSECTION, TURN RIGHT AT THE ROBOT CROSSING INGAGANE RIVER VIA RAILWAY ORS (MATUKUSA) ROBOT PROCEED STRAIGHT VIA RAILWAY STATION KARBOCHEM, TURN TREET TO NEWCASTLE, VIA ARBOR PARK TOWN HOUSES, PROCEED ON ALLEN STREET TURN RIGHT AT VOORTREKKER STREET PROCEED STRAIGHT ACROSS TERMINUS STREET ENI TOWNSHIP.
	ENGINEERING II KARDBRO TEST TURN RIGHT AT RIGHT INTO VOO	NDUSTRY. PROCEED STRAIGHT VIA ENG ING STATION, TURN RIGHT ENTER HARE BP GARAGE AND BRAD LOWS FURNISH	WESSELS ROAD VIA EMABHODINI NEWCASTLE TEXTILE INDUSTRIES AND HEAVY INE GARAGE. VIA FOUR WAY STOP PROCEED STRAIGHT, TURN RIGHT AT ROBOT VIA WICK STREET, TURN LEFT AT KINGS HOTEL INTO HARDING STREET PROCEED STRAIGHT, ERS, INTO ALLEN STREET PROCEED STRAIGHT, TURN LEFT AT KIRKLAND STREET, TURN HT ACROSS TERMINUS STREET ENTER NEWCASTLE APPROVED TAXI RANK. RETURN WITH
12.15	FROM MADADEI	0057631 - MADADENI TO ALL SECTIONS NI SHOPRITE SHOPPING CENTRE TO ALL PRITE SHOPPING CENTRE.	SECTIONS WITHIN MADADENI TOWNSHIP. PICK AND DROP TO AND FROM AND TURN TO

	<b>transport</b> Department:         Transport         Province of KwaZulu-Natal		GAZETTE LGKZNG49-2023-MAR REGION: ALL
1)	Application Number: APP0151785	2)	Gazette Number: LGKZNG49-2023-MAR
3)	Applicant: KA MGAGA ID NO. 8510025713082 Association: MHLUMAYO TAXI ASSOCIATION	4)	Applicant Address: P.O BOX3104 LADYSMITH 3370
5)	Existing Licence Holder: NOT APPLICABLE ID NO. NOT APPLICABLE	6)	Existing Licence Holder Address: NOT APPLICABLE
7)	Type of application: NEW OPERATING LICENCE	8)	Operating Licence Number: NOTAVAILABLE
9)	Vehicle Type: MINIBUS	10)	1 X 15 (SEATED) + 0 (STANDING)
11)	Region: UTHUKELA		
12.1	ROAD, TURN LEFT TO HELPMEKAAR ROAD, TURN LEFT TO N1 STREET, INTO GROUP, BACK TO HYDE STREET AND FAIRDOU CONVENT STREET (DROP OFF), TURN RIGHT TO MURCHISON	JANE, MANGWENI, I ING OF PASSENGERS SHEZI RESIDENTS, FF RIGHT MAHLABATHIN 1 TO SHEPSTONE RO GH STREET, TURN LEFT	ALLOWED ) KWAMANKANDANE, TO NTOKOZWENI PRIMARY ROM EZINKANTOLO BACK TO LADYSMITH ROAD, TURN RIGHT I RESIDENTS NEAR HADEBE RESIDENTS, BACK TO LADYSMITH AD, TURN LEFT TO FAIRDOUGH STREET TURN RIGHT TO HYDE FT TO EGERTON DRIVE, TURN RIGHT TO DIAMANA STREET,

		<b>transport</b> Department: Transport Province of KwaZulu-Natal		GAZETTE LGKZNG49-2023-MAR REGION: ALL
1)	Application Nun	nber: APP0151789	2)	Gazette Number: LGKZNG49-2023-MAR
3)	Applicant: M B M ID NO. 65052557 Association: BE		4)	Applicant Address: P.O BOX 397 BERGVILLE 3350
5)	Existing Licence ID NO. NOT APP	e Holder: NOT APPLICABLE <sup>2</sup> LICABLE	6)	Existing Licence Holder Address: NOT APPLICABLE
7)	Type of applicat	ion: NEW OPERATING LICENCE	8)	Operating Licence Number: NOTAVAILABLE
9)	Vehicle Type: M	INIBUS	10)	1 X 15 (SEATED) + 0 (STANDING)
11)	Region: UTHUK	ELA		
12.1		047620 - SANDLWANA - BERGVILLE ANA TAXI RANK, STRAIGHT WITH P1359, RETURN	ON THE SAME RO	JTE

		<b>transport</b> Department: Transport Province of KwaZulu-Natal		GAZETTE LGKZNG49-2023-MAR REGION: ALL
1)	Application Nun	nber: APP0151793	2)	Gazette Number: LGKZNG49-2023-MAR
3)	Applicant: DB M ID NO. 62031455 Association: MA		4)	Applicant Address: PO BOX 3204 MANZANA NO2 OSIZWENI 2952
5)	Existing Licence ID NO. NOT APF	e Holder: NOT APPLICABLE PLICABLE	6)	Existing Licence Holder Address: NOT APPLICABLE
7)	Type of applicat	ion: NEW OPERATING LICENCE	8)	Operating Licence Number: NOTAVAILABLE
9)	Vehicle Type: M	INIBUS	10)	1 X 15 (SEATED) + 0 (STANDING)
11)	Region: AMAJU	BA		
12.1	FROM OSIZWEN	0055826 - OSIZWENI TO KWA-MDAKANE. II (TOP - RANK) P296 ROAD PASS UBUHLEBOMZINYAT FUNDWENI,KILKEEL TO APPROVED MDAKANE TAXI RA		ANE,KWARMLAN,NAAS FARM,SPRINGBOK,JKIS JOIN P38 ROAD ND RETURN.
12.2	FROM MDAKANE FARM, KWARAM JOIN P483, CAV/ ALBERT STREE SUTHERLAND S	ILAN, MAFAHLAWANE, UBUHLEBOMZINYATHI, TOP RA AN FARM PICK AND DROP PROCEED TO KWAMATHUK	NK P296, 42 C UZA TURN RIC TREKKER ST,	MFUNDWENI, FAIBREEZE JOIN P296 JOKIS, SPRINGBOK, NAAS OMPLEX OFFLOADING AND LOADING AT ALL POINTS, NINE MILES 3HT ASIPHEPHE DRIVE. ENTER INDUSTRIAL AREA PASS N11 JOIN TURN LEFT TERMINUS ST ENTER TAXI RANK AND RETURN TO 3TREET.
12.3	FROM MDAKANE NTENDEKA, HAA LEFT KIRKLAND	ALBOOM, JOIN P296 NINE MILÉS JOIN P283, CAVAN FA	RM, KWAMATH T TERMINUS S	SHARPSTONE LAKE, KALVLAKTE, MBABANE, EMOYENI, IUKUZA JOIN N11 VIA EMMASOTSHENI ENTER ALLEN ST, TURN T ENTER APPROVED NEWCASTLE TAXI RANK AND RETURN. POINTS.

	<b>transport</b> Department:         Transport         Province of KwaZulu-Natal		GAZETTE LGKZNG49-2023-MAR REGION: ALL
1) 3)	Application Number: APP0151796 Applicant: M Z MJOLI ID NO. 6909075806089 Association: UMZIMKULU UNCEDO SERVICE TAXI ASSOCIATION	2) 4)	Gazette Number: LGKZNG49-2023-MAR Applicant Address: P O BOX 721 UMZIMKULU
5)	Existing Licence Holder: NOT APPLICABLE ID NO. NOT APPLICABLE	6)	3297 Existing Licence Holder Address: NOT APPLICABLE
7) 9)	Type of application: NEW OPERATING LICENCE Vehicle Type: MINIBUS Region: HARRY GWALA	8) 10)	<b>Operating Licence Number:</b> NOTAVAILABLE 1 X 15 (SEATED) + 0 (STANDING)
11) 12.1	3100LL1100HM10047064 - UMZIMKULU TO PRETORIA. FROM UMZIMKULU TAXI RANK TURN LEFT JOIN R56 PASS IXOPO PROCEE ALEXANDER ROAD PROCEED AND TURN LEFT JOIN CHIEF ALBERT LUTHI PASS VENREENEN PROCEED AND PASS MENTROSE PASS HARISMITH PF AND PASS DEHOEK TOLL PLAZA,HEIDELBURG PROCEED AND TURN LEFT JOIN N3 PROCEED AND PASS M2 PROCEED ON N3 TURN LEFT JOIN N1 PF (SIMONVANMODELO ROAD PROCEED AND TURN RIGHT TO DANABOOM T	ULI STREE ROCEED A I JOIN 89 E ROCEED A	T PROCEED AND JOIN HOWICK ROAD JOIN N3 PROCEED AND ND PASS WARDEN AND PASS VILLIERS TOLL PLAZA PROCEED 3ARRY MARITZ STREET TO VOSLORUS TAXI RANK RETURN LEFT ND TURN RIGHT JOIN N4 TURN LEFT JOIN OFF RAMP
12.2	3100LL12059J10047959 - FROM:UMZIMKULU TO JOHANNESBURG: FROM U RICHMOND PROCEED AND JOIN ALEXANDER ROAD TURN LEFT AND JOIN PROCEED JOIN HOWICK ROAD JOIN N3 PROCEED JOIN N5 TURN RIGH TO WARDEN PROCEED AND PASS MENTROSE PROCEED JOIN N5 TURN RIGH TO WARDEN PROCEED AND PASS VILLIERS TOLL PLAZA PROCEED AND F THERE ARE DROP-OFFS AND JOIN N3 PROCEED AND TURN LEFT JOIN M2 HARROW ROAD THROUGH COMMISIONER STREET PROCEED AND TURN STREET, TRUMPH STREET TURN RIGHT TO (WEST GATE) SELBY, MARTIN PILISO STREET PROCEED AND JOIN BREE STREET THERE ARE DROP-OF DEVILLIERS STREET TURN LEFT JOIN WANDERERS STREET PROCEED AN THE SAME ROUTE.	N CHIEF A DOI RIVEF IT TO HAR PASS HILD TURN LE RIGHT JO I STREET. FS PROCE	LBERT LUTHULI STREET PROCEED JOIN HOWICK ROAD JOIN N3 PROCEED AND PASS TUGELA PLAZA PROCEED AND PASS VAN RISMITH TAXI RANK, THERE ARE DROP-OFFS PROCEED JOIN N3 DELBURG PROCEED AND TURN LEFT TO VOLSRORUS TAXI RANK FT TO CITYDEEP. THERE ARE DROP-OFFS PROCEED JOIN IN RISSIK STREET PROCEED TURN RIGHT JOIN DEVILLIERS THERE ARE DROP-OFFS PROCEED AND TURN LEFT JOIN MTEMI SED TURN LEFT JOIN RISSIK STREET PROCEED TURN RIGHT JOIN
12.3	3100LL1205S810047951 - UMZIMKULU TO SEBOKENG FROM:UMZIMKULU TO SEBOKENG(VEREENIGING):FROM UMZIMKULU TAX PROCEED AND PASS ALEXANDER ROAD TURN LEFT JOIN CHIEF ALBERT PASS HOWICK,MOOI RIVER PROCEED AND PASS TUGELA PLAZA PROCEE PASS VILLIERS TOLL PLAZA, VILLIERS TURN LEFT JOIN R54 PROCEED ANI SEBOKENG(VEREENINGING TAXI RANK AND RETURN ON THE SAME ROU	LUTHULI S ED AND PA D PASS TH	STREET PROCEED AND JOIN HOWICK ROAD JOIN N3 PROCEED ASS MENTROSE AND PASS HARRISMITH,WARDEN PROCEED AND
12.4	3100LL21007710047955 - FROM UMZIMKULU TO DESTINATION :HARDING F CLYDESDALE PROCEED AND PASS IBISI TOWNSHIP PROCEED AND PASS RIGHT TO RIETVLEI TAXI RANK AND HOSPITAL THERE ARE DROP-OFF AN TURN LEFT AT MAGALELA JOIN N2 DROP -OFF AND PICK-UPS PROCEED / STREET PROCEED AND TURN LEFT JOIN FIELD STREET TO HARDING TAX	S RIETVLE ID PICK-UF AND TURN	I SECONDARY SENIOR SECONDARY SCHOOL PROCEED AND TURN PS RETURN BACK AND TURN RIGHT JOIN R56 PROCEED ABND I RIGHT JOIN MARCHISON STREET AND CROSS MASGRAVE
12.5	3100LL3100LL00047956 - UMZIMKULU - RIETVLEI FROM UMZIMKHULU TAXI RANK TURN RIGHT JOIN R56 PROCEED AND PA PICK-UPS PASS STRAL HOEK BRANCH (DROP-OFF & PICK-UPS) PROCEED KWAZULU AND SLOVAS (DROP-OFFS & PICK-UPS) PROCESS TO DUZE & S MATUGULU BRIDGE, TO MLOZANA (DROP-OFFS & PICK-UPS) PROCEED AN & PICK-UPS) PROCEED & CROSS ELUCINGWENI BRIDGE TO KOKSHILL S PICKUPS) PROCEED TO KWANKOSI STOP (DROP-OFFS & PICK-UPS) PRO & PICK-UPS) PROCESS AND PASS KWANOBILA SCHOOL & RIETVLEI J.S.S. ERHAWUKA BRANCH TURN RIGHT TAXI RANK AND RETURN ON THE SAMI	D TO ELUT S.DAMOYI ID CROSS TOP (DRO CESS & PA . PROCEE	HUMENI THERE ARE (DROP-OFFS & PICK UPS) PROCESS TO THERE ARE (DROP-OFFS & PICK-UPS) PROCEED AND CROSS IBISI LOCATION TO ESIMPINTSHWENI & ESIHLAHLENI (DROP-OFFS P-OFF & PICKUPS) PROCEED TO KWANKOSI STOP (DROP-OFF & ASS GRAVE YARD TO PHOLAPAKI & MAHOBE BRANCH (DROP-OFFS
12.6	3100LL6100G710047958 - UMZIMKULU TO ORKNEY FROM UMZIMKULU TAXI RANK TURN LEFT JOIN PROCEED PASS IXOPO P PROCEED AND JOIN ALEXANDER ROAD TURN LEFT, JOIN CHIEF ALBERT HOWICK, MOOI RIVER PASS TUGELA TOLL PLAZA PROCEED AND PASS V PASS KERSTEL,BETHLEHEM, TURN RIGHT JOIN R76 PASS LINDLEY PROC JOIN MULTON STREET TURN TO ORKENEY TAXI RANK AND RETURN ON T	LUTHULI S AN RENE	STREET PROCEED AND JOIN HOWICK ROAD JOIN N3 PROCEED EN, PASS MENTROSE JOIN N5, PASS HARRISMITH PROCEED AND 5 KRONSTAD, VILJOESKROON PROCEED JOIN R30 TURN RIGHT
12.7	3100LL6100IN10047054 - FROM UMZIMKHULU TO RUSTENBURG FROM UMZIMKHULU TAXI RANK TURN LEFT JOIN R56 PASS IXOPO PROCE ALEXANDER ROAD PROCEED AND TURN LEFT JOIN CHIEF ALBERT LUTHI HICK, MOOIRIVER PROCEED AND PASS TUGELA TOLL PLAZA PROCEED A HARRISMITH TAXI RANK PROCEED AND JOIN N3 PASS WARDEN PROCEE LEFT JOIN 89 BARRYMARITZ ROAD TO VOSLOORUS TAXI RANK TURN BAG LEFT JOIN R564 AND TURN RIGHT JOIN R511 PROCEED AND PASS HARET PROCEED PASS MARIKANA JOIN THABO MBEKI STREET TURN RIGHT JOII ROUTE.	ULI STREE ND PASS D AND PA CK AND JO BEESPOO	T PROCEED AND JOIN HICK ROAD JOIN N3 PROCEED AND PASS VAN REENEN AND PASS MONTROSE PROCEED AND PASS SS VILLIERS TOLL PLAZA PROCEED AND PASS HEIDELBERG TURN DIN N3 PASS M2 PASS OLIVER TAMBO AIRPORT BRANCH TURN DRT AND PROCEED AND TURN LEFT JOIN R27 PASS MOOINOOI
12.8	3100LL7100MF10047957 - UMZIMKULU TO WELKOM FROM:UMZIMKULU TO WELKOM :FROM UMZIMKULU TAXI RANK TURN LEF PROCEED AND JOIN ALEXANDER ROAD TURN LEFT JOIN CHIEF ALBERT L HOWICJK,MOOI RIVER PASS TUGELA TOLL PLAZA PROCEED AND PASS V PROCEED AND PASS KERKTEL,BETHLEHEM SENEGAL TURN RIGHT JOIN RIGHT JOIN R30 PROCEED AND TURN RIGHT TO WELKOM MOTUSI TAXI R	UTHULI S ANREEN I R70 PAS \	TREET AND JOIN HOWICK ROAD JOIN N3 PROCEED AND PASS PASS MENTROSE PROCEED AND JOIN N5 PASS HARRISMITH VENTERBURG PROCEED AND PASS VIRGINIA PROCEED AND TURN



# **transport**Department:

Department: Transport **Province of KwaZulu-Natal** 

### GAZETTE

LGKZNG49-2023-MAR

**REGION: ALL** 

12.9	3100LL8100JS10047961 - FROM:UMZIMKULU TO STANDERTON (SECUNDA) FROM UMZIMKULU TAXI RANK LEFT JOIN R56 PASS IXOPO PROCEED AND PASS RICHMOND PROCEED AND UMLAZI ROAD,THORNVILLE PROCEED AND JOIN ALEXANDER ROAD TURN LEFT JOIN CHIEF ALBERT STREET PROCEED AND JOIN HOWICK ROAD JOIN N3 PASS HOWICK,MOOI RIVER PROCEED AND PASS HARRISMITH, WARDEN PROCEED TURN LEFT JOIN R103 PROCEED TURN RIGHT JOIN R34 PASS VREDE STANDERTON AND JOIN R546 PROCEED AND PASS CHARLICILIES PROCEED AND TURN LEFT JOIN NXIMENI STREET PROCEED AND TURN RIGHT TO MBALENTLE TAXI RANK (BLUE TAXI RANK) AND RETURN ON THE SAME ROUTE.
12.10	3100LL8100MX10047055 - UMZIMKULU TO WITBANK FROM UMZIMKULU TAXI RANK TURN LEFT JOIN R56 PASS IXOPO PROCEED AND PASS RICHMOND PROCEED AND PASS THORNVILLE PROCEED AND JOIN ALEXANDER ROAD PROCEED TURN LEFT JOIN CHIEF ALBERT LUTHULI STREET PROCEED JOIN HOWICK ROAD JOIN N3 PASS MOOI RIVER PROCEED PASS TUGELA PLAZA, VAN REENEN MONTROSE PROCEED PASS HARRISMITH, WARDEN PROCEED TURN LEFT JOIN R103 PROCEED RIGHT JOIN R34 PASS VREDE JOIN R546 TO STANDERTON PROCEED AND PASS CHARLICITIES PROCEED TO KINROSS PROCEED PASS KRIEL PROCEED AND PASS TOTAL GARAGE TURN RIGHT TO VAN DYK TAXI RANK AND RETURN ON THE SAME ROUTE.

2		transport		GAZETTE	
Z		Transport Province of KwaZulu-Natal		REGION: ALL	
1)	Application Nun	nber: APP0151797	2)	Gazette Number: LGKZNG49-2023-MAR	
3)	Applicant: ZM N ID NO. 60072807 Association: WI		4)	Applicant Address: 42 NILE ROAD SCOTTSVILLE EXTENSION PIETERMARITZBURG 3201	
5)	Existing Licence ID NO. 52030254	e Holder: TC NGCOBO 140087	6)	Existing Licence Holder Address: 16 BARKER ROAD PRESTBURY PIETERMARITZBURG KWA-ZULU NATAL 3201	
7)	Type of applicat	ion: DECEASED TRANSFER	8)	Operating Licence Number: LGKZN0403002729	
9)	Vehicle Type: M	INIBUS	10)	1 X 15 (SEATED) + 0 (STANDING)	
11)	Region: UMGUN	IGUNDLOVU			
12.1	22068T22068T00	137067 - WILLOWFONTEIN TO SLATTER STREET - PME	3		
	KWANDLOVU INBOUND FROM (ORIGIN): WILLOWFONTEIN TAXI TERMINUS-WILLOWFONTEIN/Z356 (KPE0061) TO (DESTINATION): SLATTER STREET TAXI TERMINAL (KPC0023) ROUTE: WILLOWFONTEIN,N48, UNNAMED ROAD,UNNAMED ROADN48, WILLOWFONTEIN, F.J.SITHOLE. SUTHERLAND MOSES MABHIDA (EDEND/ LANGALIBALELE, RETIEF, PIETERMARITZ SLATTER. OUTBOUND: FROM (ORIGIN): SLATTER STREET TAXI TERMINAL (KPC0023) TO (DESTINATION): WILLOWFONTEIN TAXI TERMINAL (KPC0023) ROUTE: PIETERITZ, PINE, MOSES MABHIDA (EDENDALE, SUTHERLANS, F.J.SITHOLE, WILLWOFONTEIN.				
	WILLOWFONTEI B:PIETERMARIZ C: PIETERMARIT F.J.SITHOLE, WI RESTRICTIONS: ALONG WILLOW THE LOADING O	N WEST STREET BUS/TAXI STATION, WEST BURGER, M Z, WEST STREET BUS/TAXI STATION, WEST PRINCE A LLOWFONTEIN	IOSES MABHIE LEFRED, CAMP O SUNDERLAI E IS NOT PERM		
12.2	PHUPHA INBOUND: FROM (ORIGIN): TO: (DESTINATIO SUTHERLAND, N OUTBOUND: FROM (ORIGIN): TO (DESTINATIO	IOSES MABHIDA (EDENDALE), LANGALÍBALELE (LONG SLATTER STREET TAXI TERMINAL (KPC0023)	Z356 (KPE006 ITE: WILLOWF MAKERT), RE	ONTEIN, Z211 RETURN Z211, WILLOWFONTEIN, F.J.SITHOLE,	
	ALTERNATIVE R OUTBOUND A: PIETERMARIT WILLOWFONTEI B: PIETERMARIT C: PIETERMARIT F.J.SITHOLE,WIL RESTRICTIONS: ALONG WILLOW	OUTING: Z, WEST STREET BUS/TAXI STATION, WEST, JABU ND N. Z,WEST STREET BUS/TAXI STATION, WEST, BURGER Z, WEST STREET BUS/TAXI STATION, WEST, PRINCE LOWFONTEIN.	, MOSES MABI ALFRED, CAM DAD (FROM N1	MOSES MABHIDA (EDENDALE), SUTHERLAND, F.J.SITHOLE, HIDA (EDENDALE), SUTHERLAND, F.J.SITHOLE, WILLOWFONTEIN. PDRIFTT, MOSES MABHIDA (EDENDALE) SUTHERLAND 0 TO SUTHERLAND ROAD), ONLY OFF-LOADING OF PASSENGERS TE IS NOT PERMITTED.	
12.3	22068T22068T00137069 - WILLOWFONTEIN TO SLATTER STREET - PMB TOMU INBOUND: FROM (ORIGIN): WILLOWFONTEIN TAXI TERMINUS - WILLOWFONTEIN/Z356 (KPE0061) TO (DESTINATION): SLATTER STREET TAXI TERMINAL (KPC0023) ROUTE: Z356, Z371, Z381, V359, Z356, WILLOWFONTEIN, F.J.SITHOLE, SUTHERLAND, MOSES MABHIDA (EDENDALE), LANGALIBALELE (LONGMARKET), RETIEF, PIETERMARITZ, SLATTER OUTBOUND: FROM (ORIGIN): SLATTER STREET TAXI TERMINAL (KPC0023) TO (DESTINATION): WILLOWFONTEIN TAXI TERMINAL (KPC0023) TO (DESTINATION): WILLOWFONTEIN TAXI TERMINUS - WILLOWFONTEIN/Z356 (KPE0061) ROUTE: PIETERMARITZ, PINE, MOSESE MABHIDA (EDENDALE), SUNDERLAND, F.J.SITHOLE WILLOWFONTEIN ALTERNATIVE ROUTING: OUTBOUND A: PIETERMARITZ, WEST, STREET BUS/ TAXI STATION, WEST, JABU NDLOVU (LOOP) MOSES MABHIDA (EDENDALE), SUTHERLAND, F.J.SITHOLE WILLOWFONTEIN B: PIETERAMRITZ, WEST STREET BUS/ TAXI STATION, WEST BURGER, MOSES MABHIDA (EDENDALE), SUTHERLAND, F.J.SITHOLE, WILLOWFONTEIN				
	F.J.SITHOLE, WI RESTRICTIONS:	LLOWFONTEIN	AD (FROM N10	IPDRIFT, MOSES MABHIDA (EDENDALE)SUTHERLAND, TO SUNTHERLAND ROAD) ONLY OFF-LOADING OF PASSENGERS TE IS NOT PERMITTED.	

		transport	CAZETTE
240		-	GAZETTE
R		Department: Transport	LGKZNG49-2023-MAR
	Normal State	Province of KwaZulu-Natal	REGION: ALL
12.4	22068T22068T00	137070 - WILLOWFONTEIN TO SLATTER ST	REET - PMB
	FROM WILLOWF	N TAXI TERMINUS / Z356 (KPE0061) TO SLA ONTEIN TAXI TERMINUS N48, Z255,Z248, W : (LONGMARKET, RETIEF, PIETERMARITZ, S	ILLOWFONTEIN, F.J.SITHOLE, SUNDERLAND, MOSES MABHIDA (EDENDALE),
	OUTBOUND.		
		STREET TAXI TERMINAL (KPC0023)ROUTE N TAXI TERMINUS.	: PIETERMARITZ, PINE, MOSES MABHIDA (EDENDALE) SUTHERLAND, F.J.SITHOLE,
	ALTERNATIVE R	OUTING.	
	OUTBOUND.		
	SUNDERLAND, F B. PIETERMARIT Z248, Z272, Z255	J.SITHOLE,WILLOWFONTEIN, Z248, Ż272, Ż Z, WEST STREET BUS / TAXI STATION, WE , N48,WILLOWFONTEIN. Z, WEST STREET BUS/TAXI STATION, WES	T, JABU NDLOVU, WEST, JABU NDLOVU(LOOP), MOSES MABHIDA (EDENDALE) 2255, N48, WILLOWFONTEIN ST BURGER, MOSES MABHIDA (EDENDALE, SUTHERLAND, F.J. SITHOLE, WILLOWFONTEIN, T, PRINCE ALFRED, CAMPSDRIFT, MOSES MABHIDA (EDENDALE)SUTHERLAND,
	PERMITTED.THE		ROM10H00 ON SUTHERLAND ROAD) ONLY OFF-LOADING OF PASSENGERS IS SECTION OF THE ROUTE IS NOT PERMITTED. IN TAXI ASSOCIATION.
12.5	22068T22068T00	137066 - WILLOWFONTEIN TO SLATTER ST	REET - PMB
	KHUZWAYO INBOUND: FROM WILLOWF	ONTEIN TAXI TERMINUS / Z356 (KPE0061) <sup>-</sup>	TO SLATTER STREET TAXI TERMINAL(KPC0023).
		ONTEIN, Z248, Z290 RETURN Z290, Z248,W RETIEF, PIETERMARITZ, SLATTER.	LLOWFONTEIN F.J. SITHOLE, SUTHERLAND, MOSES MABHIDA (EDENDALE) LANGALIBALELE
	OUTBOUND.		
	FROM SLATTER	STREET TAXI TERMINAL(KPC0023) TO WIL	LOWFONTEIN TAXI TERMINUS / Z356 (KPE0061).
	FROM SLATTER	STREET, PIETERMARITZ, PINE, MOSES MA	BHIDA (EDENDALE) SUTHERLAND, F.J. SITHOLE, WILLOWFONTEIN.
	ALTERNATIVE R	OUTING.	
	OUTBOUND.		
	A. PIETERMARIT	Z. WEST STREET BUS/TAXI STATION. WES	T, JABU NDLOVU (LOOP) MOSES MABHIDA (EDENDALE), SUNDERLAND, F. J. SITHOLE,
	WILLOWFONTEII B. PIETERMARIT C. PIETERMARIT F.J.SITHOLE, WI	Z, WEST STREET BUS/TAXI STATION, WES Z, WEST STREET BUS/TAXI STATION, WES	T, BURGER, MOSES MABHIDA (EDENDALE), S UTHERLAND, F.J. SITHOLE, WILLOWFONTEIN ST, PRINCE ALFRED, CAMPDRIFT, MOSES MABHIDA (EDENDALE) SUTHERLAND.
	PASSENGERS IS	ALONG WILLOWFONTEIN ROAD AND F.J. S S PERMITTED. THE LOADING OF PASSENGI TIONS: DISPUTES AGAINST WILLOWFONTE	ITHOLE ROAD (FROM 10HOO ON SUTHERLAND ROAD), ONLY OFF LOADING OF ERS ALONG THIS SECTION OF THE ROUTE IS NOT PERMITTED. EIN TAXI ASSOCIATION.
12.6	1.PASSENGERS 2.ENTRY OR RAI TO THE BOARD 3.WITHOUT HAV ACT 22 OF 2000, BE SUPPLIED TO 4.AT RANKS, WH THE RANK, EXCI 5.RANK PERMITS TOWNS AND CIT GOOD FAITH AN CONFLICT DUE ERROR. IN SUCK	NKING ON PRIVATE PROPERTY IS NOT PEF BEFORE ISSUE OPERATING LICENSE. ING ENTERED INTO AN AGREEMENT WITH THE PICKING UP OR SETTING DOWN OF P ) THE BOARD. IETHER ON -STREET OR OFF-STREET, ONL ESS VEHICLES MUST HOLD ELSEWHERE A S OR LETTERS OF AUTHORITY MUST BE PI IES. ION OF ANY ROUTE OR PORTION OF A ROL D THAT SUCH ROUTE WILL BE INVALID SH TO IT HAVING BEEN APPROVED BASED ON INSTANCE THE OPERATING LICENSE MU	NLY AT DESIGNATED TAXI RANK OR TAXI STOP, WHICH SHALL EXCLUDE BUS STOPS. SMITTED WITHOUT PERMISSION OF THE LANDLORD, A COPY OF WHICH MUST BE SUPPLIED OTHER OPERATORS ON A COMMON ROUTE, AS CONTEMPLATED BY SECTION 88 (2) (B) OF ASSENGERS ON SUCH ROUTE IS NOT PERMITTED. A COPY OF SUCH AGREEMENT MUST Y THE TAXIS THAT CAN BE ACCOMMODATED IN THE DEMARCATED AREA MAY OCCUPY T DESIGNATED HOLDING AREAS. RODUCED IN RESPECT OF ALL RANKS IN MUNICIPAL ARREARS, IN PARTICULAR MAJOR JTE IS SUBJECT TO THE CONDITION THAT IT HAS BEEN APPROVED AND ALLOCATED IN OULD IT TRANSPIRE THAT THE ROUTE OR PORTION THEREOF WILL, OR HAS CAUSED INCORRECT OR FALSE INFORMATION SUPPLIED TO THE BOARD OR AS A RESULT OF AN ST BE RETURNED TO THE BOARD FOR CORRECTION.

		<b>transport</b> Department: Transport Province of KwaZulu-Natal		GAZETTE LGKZNG49-2023-MAR REGION: ALL	
1)	Application Nun	<b>ber</b> : APP0151798	2)	Gazette Number: LGKZNG49-2023-MAR	
3)	Applicant: WSB ID NO. 63052956	HADEBE	2) 4)	Applicant Address: P.O BOX 73003 OSIZWENI 2952	
5)	Existing Licence ID NO. NOT APP	Beneficial Holdshift Holds	6)	Existing Licence Holder Address: NOT APPLICABLE	
7)		ion: NEW OPERATING LICENCE	8)	Operating Licence Number: LGKZN0103000242	
9) 11)	Vehicle Type: M Region: AMAJUI		10)	1 X 15 (SEATED) + 0 (STANDING)	
11)		047394 - NEWCASTLE TO NONGOMA			
12.1			STREET LEET N11	RIGHT MR483, RIGHT R34 LEFT R33 ONTO R69 RIGHT INTO R618 T	
	NONGOMA TAXI	RANK AND RETURN.			
12.2	2100F52100NE10	0047395 - NEWCASTLE TO EMPANGENI			
		ILE TAXI RANK TURN LEFT INTO KIRKLAND ST GHT INTO R34, INTO THE TAXI RANK IN EMPAN		NTO ALLEN STREET, TURN LEFT INTO N11, TURN RIGHT INTO	
12.3	,	0047396 - NEWCASTLE TO NQUTHU			
			STREET LEFT N11 RIG	GHT MR483 RIGHT R34 ONTO NKANDE ROAD TO NQUTHU TAXI	
12.4	2100E52100M110	JRN. 0047397 - NEWCASTLE TO DUMBE			
	FROM NEWCASTLE TAXI RANK, LEFT KIRKLAND RIGHT ALLEN LEFT N11 LEFT MR483 RIGHT R34 LEFT R33 RIGHT DUMBE TAXI RANK IN PAULPIETERSBURG AND RETURN.				
2.5	2.5 2100F521004R10047398 - NEWCASTLE TO VRYHEID				
	FROM NEWCASTLE TAXI RANK, LEFT INTO KIRKLAND RIGHT ALLEN STREET LEFT MR483 RIGHT R34 LEFT R33 LEFT TO R33 VRYHEID TAXI RANK AND RETURN.				
2.6		047399 - NEWCASTLE TO DURBAN			
		ILE TAXI RANK, LEFT KIRKLAND, RIGHT ALLEN NI ROAD DURBAN TAXI RANK AND RETURN.	STREET, RIGHT N11,	LEFT N3, LEFT INTO ALICE STREET LEFT INTO ALBERT STREET	
12.7	2202BQ2207BP1	0189241 - NEWCASTLE TO DUNDEE			
12.8		ILE TAXI RANK, LEFT KIRKLAND, RIGHT ALLEN 1047401 - NEWCASTLE TO DUNDEE	STREET, RIGHT N11,	LEFT R621 LEFT R68 TO DUNDEE TAXI RANK AND RETURN	
	FROM NEWCAS	LE TAXI BANK. LEFT KIRKLAND RIGHT ALLEN	STREET RIGHT N11 L	EFT R621 LEFT R68 TO DUNDEE TAXI RANK AND RETURN.	
12.9		047402 - UTRECHT TO NEWCASTLE			
	FROM UTRECHT RANK IN NEWCA		NTO ALLEN STREET,	RIGHT INTO VOORTREKKER STREET TO TERMINAS STREET TAX	
12.10	2202BS2100F600	047408 - OSIZWENI TAXI RANK TO UTRECHT T	AXI RANK		
	FROM OSIZWEN	I TAXI RANK, RIGHT INTO MR483, LEFT R34, RIC	GHT TO UTRECHT TA	XI RANK AND RETURN.	
12.11	FROM MEMEZAN STREET, LEFT IN	ITO HARDING STREET, RIGHT INTO ALLEN STR	O MR483, TURN RIGI	XXI RANK) HT INTO ALBERT WESSELS STREET, RIGHT INTO HARDWICK KLAND STREET, RIGHT INTO VOORTREKKER STREET, RIGHT INT(	
12.12		EET TAXI RANK NEWCASTLE AND RETURN. 1047413 - OSIZWENI POST OFFICE TO NEWCAS	TLE (TERMINUS STR	EET TAXI BANK)	
	FROM OSIZWEN STREET, TURN I	I POST OFFICE ALONG OSIZ3 STREET, TURN LI	EFT INTO OB77 STRE 483, LEFT INTO N11,	ET, TURN RIGHT INTO OB2 STREET, TURN LEFT INTO OSIZ1 TURN RIGHT INTO ALLEN STREET, LEFT INTO KIRKLAND STREET	
12.13		047414 - DICKS FARM (MR483) TO NEWCASTLE		-	
	INTO HARDING S			LS STREET, TURN RIGHT INTO HARDWICK STREET, TURN LEFT , RIGHT INTO VOORTREKKER STREET, RIGHT INTO TERMINUS	
12.14		047418 - OSIZWENI TOP RANK P209 TO KWA-M	DAKANE TAXI RANK		
	FROM OSIZWENI TOP RANK P209 ROAD TO KWA-MDAKANE TAXI RANK AND RETURN.				
12.15	2100F57100LX10	047419 - OSIZWENI TO MADADENI			
		I TOWNSHIP ALL UNITS TO MADADENI TOWNSI			
12.16		047424 - MAKHANYA TAXI RANK OA75 TO NEW			
	INTO ALBERT W		K STREET, LEFT INTO	STREET, TURN LEFT OSIZ1, TURN LEFT INTO MR483, TURN RIGHT ) HARDING STREET, RIGHT INTO ALLEN STREET, LEFT INTO	



# transport Department:

Department: Transport **Province of KwaZulu-Natal** 

#### GAZETTE

LGKZNG49-2023-MAR

**REGION: ALL** 

12.17 2100F62100F500047386 - BOB SHOPPING CENTRE TO NEWCASTLE (TERMINUS STREET TAXI RANK)

	FROM BOB SHOPPING CENTRE IN OSIZWENI ALONG OSIZ8 STREET, INTO OSIZ10 STREET, TURN LEFT OSIZ9 STREET, ONTO OSIZ7 STREET, TURN RIGHT OSIZ5 STREET, TURN LEFT INTO MR483, TURN RIGHT INTO N11 STREET, TURN LEFT INTO ALBERT WESSELS STREET, RIGHT INTO ALLEN STREET, LEFT INTO KIRKLAND STREET, RIGHT INTO VOORTREKKER STREET, RIGHT INTO TERMINUS STREET TAXI RANK NEWCASTLE AND RETURN
12.18	2202BQ2206LS10189243 - NEWCASTLE TO DURBAN
	FROM NEWCASTLE TAXI RANK TURN LEFT INTO KIRKLAND THEN TURNS RIGHT INTO ALLEN STREET THEN TURNS RIGHT INTO N11 THEN TURNS LEFT INTO N3 THEN TURNS LEFT INTO ALICE STREET THEN TURNS LEFT INTO ALBERT STREET THEN TURNS RIGHT INTO UMGENI ROAD DURBAN TAXI RANK AND RETURN.
12.19	2202BQ22076I10189247 - NEWCASTLE TO NONGOMA
	FROM NEWCASTLE TAXI RANK TURN LEFT INTO KIRKLAND THEN TURNS RIGHT INTO ALLEN STREET THEN TURNS LEFT INTO N11 THEN TURNS RIGHT INTO MR483 THEN TURNS RIGHT INTO R34 THEN TURNS LEFT INTO R33 THEN ONTO R69 THEN TURNS RIGHT INTO R618 TO NONGOMA TAXI RANK AND RETURN.
12.20	2202BQ2207J810189248 - NEWCASTLE TO PAULPIETERSBURG
	FROM NEWCASTLE TAXI RANK TURN LEFT INTO KIRKLAND THEN TURNS RIGHT INTO ALLEN THEN TURNS LEFT INTO N11 THEN TURN LEFT INTO MR483 THEN TURN RIGHT INTO R34 THEN TURN LEFT INTO R33 THEN TURN RIGHT INTO DUMBE TAXI RANK IN PAUL PIETERSBURG AND RETURN.
12.21	2202BQ2202BQ00189240 - UTRECHT TO NEWCASTLE
	FROM UTRECHT TAXI RANK INTO R34 THEN INTO MR483 THEN INTO N11 THEN INTO ALLEN STREET THEN RIGHT INTO VOORTREKKER STREET THEN TO TERMINAS STREET TAXI RANK IN NEWCASTLE.
12.22	2202BQ2207XJ10189246 - NEWCASTLE TO EMPANGENI
	FROM NEWCASTLE TAXI RANK, TURN LEFT INTO KIRKLAND STREET THEN TURN RIGHT INTO ALLEN STREET THEN TURN LEFT INTO N11 THEN TURN RIGHT INTO MR483 THEN TURN RIGHT INTO R34 THEN TO THE TAXI RANK IN EMPANGENI AND RETURN.
12.23	2100F521004P10047400 - NEWCASTLE TO PIETERMARITZBURG
	FROM NEWCASTLE TAXI RANK, LEFT KIRKLAND, RIGHT ALLEN STREET, RIGHT N11, LEFT INTO N3 RIGHT INTO CHURCH STREET TO PIETERMARITZBURG TAXI RANK AND RETURN.

	Depa Trans	nsport rtment: port nce of KwaZulu-Natal		GAZETTE LGKZNG49-2023-MAR REGION: ALL
1)	Application Number: AF	P0151805	2)	Gazette Number: LGKZNG49-2023-MAR
3)	Applicant: EJ NZIMA ID NO. 6012135745080 Association: MASIHAME	BISANE BARA BUFFALO FLATS T.A	4)	Applicant Address: P.O BOX 866 NEWCASTLE 2940
5)	Existing Licence Holder ID NO. NOT APPLICABL		6)	Existing Licence Holder Address: NOT APPLICABLE
7)	Type of application: NE	W OPERATING LICENCE	8)	Operating Licence Number: NOTAVAILABLE
9)	Vehicle Type: MINIBUS		10)	1 X 15 (SEATED) + 0 (STANDING)
11)	Region: AMAJUBA			
12.1	FROM MDAKANE APPRO FARM, KWARAMLAN, MA JOIN P483, CAVAN FARM ALBERT STREET, TURN I	FAHLAWANE, UBUHLEBOMZINYATHI, TOF PICK AND DROP PROCEED TO KWAMATH LEFT KIRKLAND STREET, TURN RIGHT VO	P RANK P296, 42 CO HUKUZA TURN RIG ORTREKKER ST, 1	NFUNDWENI, FAIBREEZE JOIN P296 JOKIS, SPRINGBOK, NAAS DMPLEX OFFLOADING AND LOADING AT ALL POINTS, NINE MILES HT ASIPHEPHE DRIVE. ENTER INDUSTRIAL AREA PASS N11 JOIN URN LEFT TERMINUS ST ENTER TAXI RANK AND RETURN TO TREET. RESCTRICTIONS ? NO RESTRICTION TO AND FROM.
12.2	2202BS2202BQ00055826 - OSIZWENI TO KWA-MDAKANE. FROM OSIZWENI (TOP - RANK) P296 ROAD PASS UBUHLEBOMZINYATHI,MAFAHLAWANE,KWARMLAN,NAAS FARM,SPRINGBOK,JKIS JOIN P38 ROAD FAIRBREEZE,MFUNDWENI,KILKEEL TO APPROVED MDAKANE TAXI RANK,DIRECT AND RETURN.			
12.3	FROM MDAKANE APPRO FARM, KWARAMLAN, MA JOIN P483, CAVAN FARM ALBERT STREET, TURN SUTHERLAND ST, TURN	FAHLAWANE, UBUHLEBOMZINYATHI, TOP PICK AND DROP PROCEED TO KWAMATH	P RANK P296, 42 CO HUKUZA TURN RIG ORTREKKER ST, 1	IFUNDWENI, FAIBREEZE JOIN P296 JOKIS, SPRINGBOK, NAAS OMPLEX OFFLOADING AND LOADING AT ALL POINTS, NINE MILES IHT ASIPHEPHE DRIVE. ENTER INDUSTRIAL AREA PASS N11 JOIN 'URN LEFT TERMINUS ST ENTER TAXI RANK AND RETURN TO TREET.

		<b>transport</b> Department: Transport Province of KwaZulu-Natal		GAZETTE LGKZNG49-2023-MAR REGION: ALL	
1)	Application Nur	nber: APP0151814	2)	Gazette Number: LGKZNG49-2023-MAR	
3)	Applicant: M JA ID NO. 95100154 Association: TU		4)	Applicant Address: P.O BOX 1709 TUGELA FERRY 3010	
5)	Existing Licence ID NO. NOT APP	e Holder: NOT APPLICABLE PLICABLE	6)	Existing Licence Holder Address: NOT APPLICABLE	
7)	Type of applicat	ion: NEW OPERATING LICENCE	8)	Operating Licence Number: NOTAVAILABLE	
9)	Vehicle Type: M	INIBUS	10)	1 X 15 (SEATED) + 15 (STANDING)	
11)	Region: UMZIN	/ATHI			
12.1	MBANGWENI, O WITH RETIEF, T	PHATE, OPHATE, THEN TURN LEFT WITH P73 TO F	R74, THEN TURN R	A-KOPI, THEN KWAKOPI TURN RIGHT WITH P128 PASS IGHT WITH R74 STRAIGHT TO RETIEF STREET, THEN TURN LEFT TREET TO WEENEN TAXI RANK DROP OFF AND RETURN BACK	
12.2				/ R33, TURN RIGHT INTO P1272 PASS SIVIVANENI PICK AND DROP, II DROP OFF AND PICK UP AND RETURN USING THE SAME ROUTE	
12.3	2202C722068T10052777 - TUGELA FERRY TO PIETERMARITZBURG FROM APPROVED TAXI RANK IN TUGELA FERRY INTO R33 PASS GREYTOWN, PASS NEW HANOVER INTO OLD GREYTOWN ROAD INTO PIETERMARITZBURG TAXI RANK, RETURN ALONG FORWARD ROUTE IN REVERSE.				
12.4		0052781 - TUGELA FERRY TO POMEROY ED TAXI RANK IN TUGELA FERRY INTO R33 AND PI	ROCEED TO POME	ROY TAXI RANK, RETURN ALONG THE SAME ROUTE.	
12.5	FROM APPROVE			NEW HANOVER INTO OLD GREYTOWN ROAD INTO N3 DROP OFF IND LOAD PASSENGERS, RETURN ALONG THE FORWARD ROUTE	

		transport		GAZETTE
Q		Department:		LGKZNG49-2023-MAR
		Transport		REGION: ALL
	ALASSERIES SALES	Province of KwaZulu-Natal		REGION: ALL
1)	Application Nur	nber: APP0151816	2)	Gazette Number: LGKZNG49-2023-MAR
3)	Applicant: M JA ID NO. 95100154 Association: TU		4)	Applicant Address: P.O BOX 1709 TUGELA FERRY 3010
5)	Existing Licenc ID NO. NOT APP	e Holder: NOT APPLICABLE PLICABLE	6)	Existing Licence Holder Address: NOT APPLICABLE
7)	Type of application	tion: NEW OPERATING LICENCE	8)	Operating Licence Number: NOTAVAILABLE
9)	Vehicle Type: N		10)	1 X 15 (SEATED) + 0 (STANDING)
11)	Region: UMZIN	YATHI		
12.1	MBANGWENI, O WITH RETIEF, T	PHATE, OPHATE, THEN TURN LEFT WITH P73 TO R74	, THEN TURN RI	-KOPI, THEN KWAKOPI TURN RIGHT WITH P128 PASS GHT WITH R74 STRAIGHT TO RETIEF STREET, THEN TURN LEFT REET TO WEENEN TAXI RANK DROP OFF AND RETURN BACK
12.2	STATION, CARF		OBOTS, TURN LI	R33 PASS CWAKA, PASS POMEROY, PASS HELPMEKAAR POLICE EFT INTO WILSON STREET, TURN WITH VICTORIA STREET, THEN TH PASSENGERS USING THE SAME ROUTE.
12.3				R33, TURN RIGHT INTO P1272 PASS SIVIVANENI PICK AND DROP, I DROP OFF AND PICK UP AND RETURN USING THE SAME ROUTE
12.4		PASS GUNJANA UP TO MLILWENI AREA OF MZWENI D		OSPITAL TO NGIDI, THEN TURN WITH D1363 PASS STHUBENI PICK ICK UP AND RETURN BACK USING THE SAME ROUTE UP TO
12.5	FROM APPROV	0052777 - TUGELA FERRY TO PIETERMARITZBURG ED TAXI RANK IN TUGELA FERRY INTO R33 PASS GRE BURG TAXI RANK, RETURN ALONG FORWARD ROUTE		NEW HANOVER INTO OLD GREYTOWN ROAD INTO
12.6		0052780 - TUGELA FERRY TO GREYTOWN ED TAXI RANK IN TUGELA FERRY INTO R33 ROADS, P	ASS KEATES DF	RIFT - INTO GREYTOWN TAXI RANK RETURN ALONG THE SAME
12.7		00052781 - TUGELA FERRY TO POMEROY ED TAXI RANK IN TUGELA FERRY INTO R33 AND PRO	CEED TO POME	ROY TAXI RANK, RETURN ALONG THE SAME ROUTE.
12.8	FROM APPROVI			NEW HANOVER INTO OLD GREYTOWN ROAD INTO N3 DROP OFF ND LOAD PASSENGERS, RETURN ALONG THE FORWARD ROUTE
12.9	OPHATHE AREA		JSANI, PASS KW	KOPI TURN RIGHT INTO P368 PASS MBANGWENI AREA, PASS A-NHLIWE TURN INTO REIEF STRAIGHT TO WEENEN THEN TURN AXI RANK AND RETURN ALONG THE SAME ROUTE.
12.10		09 - FROM TUGELA FERRY TAXI TURN LEFT INTO R33 BINE,FABENI STADIUM, EZILIMENI,KEATE'S DRIFT,EM		OP OFF PASSENGERS ONLY.CARRY ON WITH R33 DROP-OFF AT MPANZA AND RETURN ALONG THE SAME ROUTE.
12.11	MHLANGANE, P			RN RIGHT INTO P280 PASS MSHAYEZAFE, PASS MBABANE,PASS RN LEFT INTO VALLEY STREET AND TURN RIGHT INTO TAXI RANK
		ROP PASSENGERS TO AND FROM.		
12.12		50 - FROM TUGELA FERRY TAXI TURN RIGHT INTO R I STREET R68, TURN LEFT INTO SMITH STREET PROC		IEROY, PASS POMEROY VIA R33 TO HELPMEKAAR, CARRY ON E TAXI RANK.
	OFFLOAD AND	LOAD AND RETURN ALONG THE SAME ROUTE.		

		<b>transport</b> Department: Transport Province of KwaZulu-Natal		<b>GAZETTE</b> LGKZNG49-2023-MAR REGION: ALL	
1) 3)	Applicant: ZS SI ID NO. 70032955		2) 4)	Gazette Number: LGKZNG49-2023-MAR Applicant Address: PO. BOX 98143 IBISI T/SHIP UMZIMKHULU	
5)	Existing Licence ID NO. NOT APF	e Holder: NOT APPLICABLE PLICABLE	6)	3304 Existing Licence Holder Address: NOT APPLICABLE	
7) 9) 11)	Type of applicat Vehicle Type: M Region: HARRY		8) 10)	<b>Operating Licence Number:</b> NOTAVAILABLE 1 X 15 (SEATED) + 0 (STANDING)	
12.1	FROM UMZIMKU ALEXANDER RO PASS VENREEN AND PASS DEHO JOIN N3 PROCE	EN PROCEED AND PASS MENTROSE PASS HARISMITH PRO	I STREE CEED AI OIN 89 B ICEED A	T PROCEED AND JOIN HOWICK ROAD JOIN N3 PROCEED AND ND PASS WARDEN AND PASS VILLIERS TOLL PLAZA PROCEED ARRY MARITZ STREET TO VOSLORUS TAXI RANK RETURN LEFT ND TURN RIGHT JOIN N4 TURN LEFT JOIN OFF RAMP	
12.2	RICHMOND PRO PROCEED JOIN RENEEN PROCE TO WARDEN PR THERE ARE DRO HARROW ROAD STREET, TRUMP PILISO STREET	ICEED AND JOIN ALEXANDER ROAD TURN LEFT AND JOIN ( HOWICK ROAD JOIN N3 PROCEED AND PASS HOWICK, MOC EED AND PASS MENTROSE PROCEED JOIN N5 TURN RIGHT OCEED AND PASS VILLIERS TOLL PLAZA PROCEED AND PA DP-OFFS AND JOIN N3 PROCEED AND TURN LEFT JOIN M2 T THROUGH COMMISIONER STREET PROCEED AND TURN N PH STREET TURN RIGHT TO (WEST GATE) SELBY, MARTIN S PROCEED AND JOIN BREE STREET THERE ARE DROP-OFFS AGET TURN LEFT JOIN WANDERERS STREET PROCEED AND	CHIEF AL DI RIVER TO HARI SS HILD URN LEI GHT JOI TREET. S PROCE	J TAXI RANK TURN LEFT JOIN R56 PASS IXOPO PROCEED AND BERT LUTHULI STREET PROCEED JOIN HOWICK ROAD JOIN N3 PROCEED AND PASS TUGELA PLAZA PROCEED AND PASS VAN 3ISMITH TAXI RANK, THERE ARE DROP-OFFS PROCEED JOIN N3 ELBURG PROCEED AND TURN LEFT TO VOLSRORUS TAXI RANK TT TO CITYDEEP. THERE ARE DROP-OFFS PROCEED JOIN N RISSIK STREET PROCEED TURN RIGHT JOIN DEVILILIERS THERE ARE DROP-OFFS PROCEED AND TURN LEFT JOIN MTEMI ED TURN LEFT JOIN RISSIK STREET PROCEED TURN RIGHT JOIN EFT TO JOHANNESBURG PARK CITY TAXI RANK AND RETURN ON	
12.3	FROM:UMZIMKU PROCEED AND PASS HOWICK,M PASS VILLIERS	PASS ALEXANDER ROAD TURN LEFT JOIN CHIEF ALBERT LU 1001 RIVER PROCEED AND PASS TUGELA PLAZA PROCEED	JTHULI S AND PA PASS TH	IRN LEFT JOIN R56 PASS IXOPO PROCEED AND PASS RICHMOND ITREET PROCEED AND JOIN HOWICK ROAD JOIN N3 PROCEED SS MENTROSE AND PASS HARRISMITH, WARDEN PROCEED AND REE RIVER, PROCEED TURN RIGHT JOIN R28 AND TURN RIGHT TO	
12.4	CLYDESDALE PI RIGHT TO RIETV TURN LEFT AT N	ROCEED AND PASS IBISI TOWNSHIP PROCEED AND PASS F	RIETVLEI PICK-UP D TURN		
12.5	STILLET FROEDED AND FORM LET FJOINT HELD STILLED STILLED STILLED FRANDING TAX HANK AND RETORING IN THE SAME ROOTE. 3100LL3100LL00047956 - UMZIMKULU - RIETVLEI FROM UMZIMKHULU TAXI RANK TURN RIGHT JOIN R56 PROCEED AND PASS CLYDESDALE PASS MABHOLIDI BRANCH AND THERE ARE DROP-OFFS PICK-UPS PASS STRAL HOEK BRANCH (DROP-OFF & PICK-UPS) PROCEED TO ELUTHUMENI THERE ARE (DROP-OFFS & PICK-UPS) PROCESS TO KWAZULU AND SLOVAS (DROP-OFFS & PICK-UPS) PROCESS TO DUZE & S.DAMOYI THERE ARE (DROP-OFFS & PICK-UPS) PROCEED AND CROSS MATUGULU BRIDGE, TO MLOZANA (DROP-OFFS & PICK-UPS) PROCEED AND CROSS IBISI LOCATION TO ESIMPINTSHWENI & ESIHLAHLENI (DROP-OFF & PICK-UPS) PROCEED & CROSS ELUCINGWENI BRIDGE TO KOKSHILL STOP (DROP-OFF & PICKUPS) PROCEED TO KWANKOSI STOP (DROP-OFF & PICK-UPS) PROCEED TO KWANKOSI STOP (DROP-OFFS & PICK-UPS) PROCESS & PASS GRAVE YARD TO PHOLAPAKI & MAHOBE BRANCH (DROP-OFF & PICK-UPS) PROCEED SAND PASS KWANOBILA SCHOOL & RIETVLE J.S.S. PROCEED AND CROSS DONKERHOEK BRIDGE & PASS BRIDGE PASS ERHAWUKA BRANCH TURN RIGHT TAXI RANK AND RETURN ON THE SAME ROUTE.				
12.6	FROM UMZIMKU PROCEED AND HOWICK, MOOI PASS KERSTEL,	JOIN ALEXANDER ROAD TURN LEFT, JOIN CHIEF ALBERT LL RIVER PASS TUGELA TOLL PLAZA PROCEED AND PASS VAI	ITHULI S N RENEE ED PASS	ASS RICHMOND PROCEED AND PASS UMLAAS ROAD THORNVILLE TREET PROCEED AND JOIN HOWICK ROAD JOIN N3 PROCEED N, PASS MENTROSE JOIN N5, PASS HARRISMITH PROCEED AND KRONSTAD, VILJOESKROON PROCEED JOIN R30 TURN RIGHT ROUTE.	
12.7	FROM UMZIMKH ALEXANDER RO HICK, MOOIRIVE HARRISMITH TA LEFT JOIN 89 BA LEFT JOIN R564	R PROCEED AND PASS TUGELA TOLL PLAZA PROCEED ANI XI RANK PROCEED AND JOIN N3 PASS WARDEN PROCEED J RRYMARITZ ROAD TO VOSLOORUS TAXI RANK TURN BACK AND TURN RIGHT JOIN R511 PROCEED AND PASS HARETBI	I STREE D PASS V AND PAS AND JO EESPOO	T PROCEED AND JOIN HICK ROAD JOIN N3 PROCEED AND PASS	
12.8	FROM:UMZIMKU PROCEED AND HOWICJK,MOOI PROCEED AND	RIVER PASS TUGELA TOLL PLAZA PROCEED AND PASS VAN	THULI S <sup>.</sup> NREEN F '0 PAS V	TREET AND JOIN HOWICK ROAD JOIN N3 PROCEED AND PASS ASS MENTROSE PROCEED AND JOIN N5 PASS HARRISMITH ENTERBURG PROCEED AND PASS VIRGINIA PROCEED AND TURN	
12.9	FROM UMZIMKU AND JOIN ALEXA PROCEED AND R546 PROCEED	ANDER ROAD TURN LEFT JOIN CHIEF ALBERT STREET PRO PASS HARRISMITH, WARDEN PROCEED TURN LEFT JOIN R1	CEED AN 03 PROC	CHMOND PROCEED AND UMLAZI ROAD, THORNVILLE PROCEED ID JOIN HOWICK ROAD JOIN N3 PASS HOWICK, MOOI RIVER SEED TURN RIGHT JOIN R34 PASS VREDE STANDERTON AND JOIN STREET PROCEED AND TURN RIGHT TO MBALENTLE TAXI RANK	



#### GAZETTE LGKZNG49-2023-MAR

**REGION: ALL** 

12.10

3100LL8100MX10047055 - UMZIMKULU TO WITBANK FROM UMZIMKULU TAXI RANK TURN LEFT JOIN R56 PASS IXOPO PROCEED AND PASS RICHMOND PROCEED AND PASS THORNVILLE PROCEED AND JOIN ALEXANDER ROAD PROCEED TURN LEFT JOIN CHIEF ALBERT LUTHULI STREET PROCEED JOIN HOWICK ROAD JOIN N3 PASS MOOI RIVER PROCEED PASS TUGELA PLAZA, VAN REENEN MONTROSE PROCEED PASS HARRISMITH, WARDEN PROCEED TURN LEFT JOIN R103 PROCEED RIGHT JOIN R34 PASS VHEDE JOIN R546 TO STANDERTON PROCEED AND PASS CHARLICITIES PROCEED TO KINROSS PROCEED PASS KRIEL PROCEED AND PASS TOTAL GARAGE TURN RIGHT TO VAN DYK TAXI RANK AND RETURN ON THE SAME ROUTE.

		<b>transport</b> Department: Transport <b>Province of KwaZulu-Natal</b>		GAZETTE LGKZNG49-2023-MAR REGION: ALL
1)	Application Nun	nber: APP0151834	2)	Gazette Number: LGKZNG49-2023-MAR
3)	Applicant: B MK ID NO. 81100452 Association: BU		4)	Applicant Address: 24 ARNE CRESCENT MONTCLAIR DBN 4004
5)	Existing Licence ID NO. NOT APP	e Holder: NOT APPLICABLE PLICABLE	6)	Existing Licence Holder Address: NOT APPLICABLE
7)	Type of applicat	tion: NEW OPERATING LICENCE	8)	Operating Licence Number: LGKZN0503000427
9)	Vehicle Type: M	IINIBUS	10)	1 X 14 (SEATED) + 0 (STANDING)
11)	Region: HARRY	GWALA	-	
12.1	INBOUND FROM MANZI (MURRAY OUTBOUND: FROM: DURBAN (EDENDALE) RO RESTRICTIONS: IN PINETOWN, C	Y) ROAD, CB DOWNES, MARKET, N3, M13, OLD MAIN RO I ROUTE - PASSING: N3, MARKET ROAD, CB DOWNES, G NAD, MR7, MR23,D782 TO BULWER. : DNLY OFF-LOADING OF PASSENGERS IS PERMITTED. TH	AD, CROMPT	IZI (MURRAY)ROAD, ARCHIE GUMEDE (NEWPRT), MOSES MABHIDA
12.2		)051150 - BULWER TO UNDERBERG 1: BULWER ROUTE - PASSING: MR7.P126 TO UNDERBER(	G.	
	OUTBOUND FRO	DM: UNDERBERG ROUTE - PASSING: P126,MR7 TO BULW	/ER.	
12.3		0051144 - BULWER TO PIETERMARITZBURG.		
				T) STREET, RETIEF STREET, PIETERMARITZ STREET, HAVELOCK
		OM BAVERSTOCK TAXI TERMINAL-OFF PINE/HAVELOCK IG: HAVELOCK STREET,PINE STREET,MOSES MABHIDA(		ROAD, MR7 TO BULWER.

		transport		GAZETTE	
2		Department:			
2		Transport		REGION: ALL	
	ALL	Province of KwaZulu-Natal			
1)	Application Nur Applicant: MM I	nber: APP0151867	2)	Gazette Number: LGKZNG49-2023-MAR Applicant Address:	
3)	ID NO. 6809085		4)	UNIT 43 BLOCK J SJ SMITH 20 MOBENI 4052	
5)	Existing Licenc ID NO. NOT APP	e Holder: NOT APPLICABLE PLICABLE	6)	Existing Licence Holder Address: NOT APPLICABLE	
7)	Type of applica	tion: NEW OPERATING LICENCE	8)	Operating Licence Number: LKNKZN0150076	
9)	Vehicle Type: M		10)	1 X 9-16 (SEATED) + 0 (STANDING)	
11) 12.1	Region: NINGIZ	MU 2 0054816 - MARKET ROAD RANK 59 TO HARDING.			
12.1				N2 SOUTH COAST BOUND FREEWAY. TRAVEL PAST DURBAN	
		IZIMTOTI, UMKOMAAS, SCOTTBURGH, SEZELA, HIBBERDE		ORT SHEPSTONE TURN INTO N2 PASS MARBURG, PADDOCK AND	
	RETURN.				
	ROAD (ISIPINGO INTERSECTION TO REUNION. D PROCEED TO R EDWARD HOSP	) WEST) AT THE JUNCTION TURN LEFT INTO JEFFELS ANI WITH BALTEX AND PROCEED PAST ROBOT INTERSECTIO RIVE TO ROBOT M30 UMLAZI AND TURN LEFT FOR ABOUT OBOT NEXT TO GLEBLANDS HOSTELS (R102) DRIVE INTO ITAL, DALBRIDGE TURN INTO GALE STREET AND PROCEE	D TURN RI DN WITH ST T 100 METF D SOUTH C ED TO WES	ED ALONG SAME ROAD UP TO ISIPINGO. TURN INTO JOYNER GHT INTO WILCOX. AT THE NEXT ROBOT DRIVE PAST IROUD INTO R102 ISIPINGO RAIL TURN LEFT INTO OLD MAIN ROAD RES AND DROP PASSENGERS. TURN BACK INTO M30 AND OAST ROAD, UMBILO R102, ROSSBURGH, CONGELA, KING IT STREET, TURN INTO WARWICK AVENUE, TURN RIGHT INTO SOLDIERS WAY, TURN INTO LEOPOLD STREET AND INTO MARKET	
12.2	2206LS21008S1	0054817 - 4. MARKET ROAD RANK 59 TO IZINGOLWENI.			
	FROM DURBAN'S MARKET ROAD TURN INTO M4 SOUTH COAST, PROCEED TO THE N2 SOUTH COAST BOUND FREEWAY. TRAVEL PAST DURBAN AIRPORT, AMANZIMTOTI, UMKOMAAS, SCOTTBURGH, SEZELA, HIBBERDENE AND PORT SHEPSTONE TURN INTO N2 PASS MARBURG, PADDOCK AND TURN LEFT TO IZINGOLWENI RANK. FROM IZINGOLWENI TAXI RANK PICK UP PASSENGERS AND TURN INTO N2 AND PROCEED ALONG SAME ROAD UP TO ISIPINGO. TURN INTO JOYNER ROAD (ISIPINGO WEST) AT THE JUNCTION TURN LEFT INTO JEFFELS AND TURN RIGHT INTO WILCOX. AT THE NEXT ROBOT DRIVE PAST INTERSECTION WITH BALTEX AND PROCEED PAST ROBOT INTERSECTION WITH STROUD INTO R102 ISIPINGO RAIL. TURN LEFT INTO OLD MAIN ROAD TO REUNION. DRIVE TO ROBOT M30 UMLAZI AND TURN LEFT FOR ABOUT 100 METRES AND DROP PASSENGERS. TURN BACK INTO M30 AND PROCEED TO ROBOT NEXT TO GLEBLANDS HOSTELS (R102) DRIVE INTO SOUTH COAST ROAD, UMBILO R102, ROSSBURGH, CONGELA, KING EDWARD HOSPITAL, DALBRIDGE TURN INTO GALE STREET AND PROCEED TO WEST STREET, TURN INTO WARWICK AVENUE, TURN RIGHT INTO ALICE STREET, TURN LEFT INTO ALEFT INTO ALBERT, TURN RIGHT INTO UMNGENI, TURN INTO SOLDIERS WAY, TURN INTO LEOPOLD STREET AND INTO MARKET ROAD.				
12.3	2206LS22024E1	0054818 - 5. MARKET ROAD 59 TO KOKSTAD.			
	AIRPORT, AMAN			N2 SOUTH COAST BOUND FREEWAY. TRAVEL PAST DURBAN ORT SHEPSTONE TURN INTO N2 PASS MARBURG, PADDOCK,	
	RETURN				
	ROAD (ISIPINGO INTERSECTION TO REUNION. E	) WEST) AT THE JUNCTION TURN LEFT INTO JEFFELS ANI WITH BALTEX AND PROCEED PAST ROBOT INTERSECTIO	D TURN RI N WITH ST T 100 MET	ROUD INTO R102 ISIPINGO RAIL.TURN LEFT INTO OLD MAIN ROAD RES AND DROP PASSENGERS.TURN BACK INTO M30 AND	
12.4	FROM DURBAN AIRPORT, AMAN		ENE AND P	N2 SOUTH COAST BOUND FREEWAY. TRAVEL PAST DURBAN ORT SHEPSTONE TURN INTO N2 PASS MARBURG, PADDOCK, TIELE TAXI RANK PICK UP PASSENGERS.	
	RETURN				
	JEFFELS AND T INTERSECTION LEFT FOR ABOU	URN RIGHT INTO WILCOX. AT THE NEXT ROBOT DRIVE PA WITH STROUD INTO R102 ISIPINGO RAIL.TURN LEFT INTO	AST INTER OOLD MAIN O M30 ANI	(NER ROAD (ISIPINGO WEST) AT THE JUNCTION TURN LEFT INTO SECTION WITH BALTEX AND PROCEED PAST ROBOT I ROAD TO REUNION. DRIVE TO ROBOT M30 UMLAZI AND TURN D PROCEED TO ROBOT NEXT TO GLEBLANDS HOSTELS (R102)	
12.5		0054830 - 12. MARKET ROAD RANK 59 TO PORT SHEPSTO			
	AIRPORT, AMAN		ENE. TURI	N2 SOUTH COAST BOUND FREEWAY. TRAVEL PAST DURBAN I INTO R102 A AND PROCEED PASS UMZUMBE, PUMULA, MELVILLE, NI, PORT SHEPSTONE (TAXI CITY/RYDER STREET RANK).	
	JOYNER ROAD INTERSECTION ROAD TO REUN TO GLEBLANDS TURN INTO GAL	(ISIPINGO WEST) AT THE JUNCTION TURN LEFT INTO JEF WITH BALTEX AND PROCEED PAST ROBOT INTERSECTIO ION. DRIVE TO ROBOT M30 UMLAZI AND TURN LEFT FOR HOSTELS (R102) DRIVE INTO SOUTH COAST ROAD, UMB	FELS AND ON WITH ST ABOUT 10 ILO R102, F WARWICK	INTERNATIONAL AIRPORT TURN LEFT AT ISIPINGO. TURN INTO TURN RIGHT INTO WILCOX. AT THE NEXT ROBOT DRIVE PAST IROUD INTO R102 ISIPINGO RAIL. TURN LEFT INTO OLD MAIN 0 METRES. TURN BACK INTO M30 AND PROCEED TO ROBOT NEXT ROSSBURGH, CONGELA, KING EDWARD HOSPITAL, DALBRIDGE AVENUE, TURN RIGHT INTO ALICE STREET, TURN LEFT INTO POLD STREET AND INTO MARKET ROAD.	

K		transnart		0 A 7 F T F	
25		transport Department:		GAZETTE	
2		Transport		LGKZNG49-2023-MAR	
	AND	Province of KwaZulu-Natal		REGION: ALL	
1)	Application Nur	nber: APP0151868	2)	Gazette Number: LGKZNG49-2023-MAR	
3)	Applicant: SS T ID NO. 71112754		4)	Applicant Address: PO BOX 51245	
		SIZWENI TAXI ASSOCIATION		OSIZWENI 2952	
5)	Existing Licence ID NO. NOT APP	e Holder: NOT APPLICABLE PLICABLE	6)	Existing Licence Holder Address: NOT APPLICABLE	
7)	Type of applicat	tion: NEW OPERATING LICENCE	8)	Operating Licence Number: NOTAVAILABLE	
9)	Vehicle Type: M		10)	1 X 15 (SEATED) + 0 (STANDING)	
11)	Region: AMAJU				
12.1		0151428 - NEWCASTLE TO BENONI			
	FROM TERMINUS TURN LEFT TO VOORTREKKER STREET AND TURN LEFT TO KIRKLAND STREET AND PROCEED TILL INTERSECTION AND TURN TO ALLEN STREET, PROCEED TILL OFF- RAMP TO VOLKSRUST AND JOIN N11 NATIONAL ROAD PROCEED TILL LANGSNEK STREET IN VOLKSRU PROCEED TILL JOUBERT STREET AND TURN LEFT TO DAN PIENAAR STREET AND TURN RIGHT TO R23 TO STANDERTON PROCEED TILL BOTH/ STREET IN STANDERTON, PROCEED TILL HANDER STREET AND PROCEED TILL LOMBARD STREET AND TURN LEFT TO R23 TO THEILDBERG TUF KOC STREET AND TURN LEFT TO BOUMANN STREET AND TURN LEFT TO R50 TO LEANDRA. PROCEED AND TURN LEFT TO R17 AND TURN LEFT R29 TO SPRINGS AND TURN LEFT TO EMELO ROAD, PROCEED TILL SECOND AVENUE AND TURN RIGHT TO TAXI ? RANK FROM THERE TURN I TO FIRST STREET AND TURN LEFT TO STREET AND TURN LEFT TO FOURTH AVENUE. PROCEED TILL R29 AND PROCEED TILL R51 TO BENONI AND TURN RIGHT TO SECOND STREET AND TURN LEFT TO FOURTH AVENUE. PROCEED TILL R29 AND PROCEED TILL R51 TO UVENT TO FIRST STREET AND TURN RIGHT TO SECOND STREET AND TURN LEFT TO FOURTH AVENUE. PROCEED TILL R29 AND PROCEED TILL R51 TO HARPUREVA STREET AND TURN RIGHT TO BENONI RANK NEAR THE STATION FROM BENONI TURN RIGHT TO LITON ROAD AND TURN RIGHT TO LIVERPOOL ROAD AND TURN RIGHT TO BENONI RANK NEAR THE STATION FROM BENONI TURN RIGHT TO LITON ROAD AND TURN RIGHT TO COMMISSIONER STREET, TURN LEFT TO MAN DYK, TURN RIGHT TO BARRY MARIAS ROAD AND TURN RIGHT TO R21 DO HEILDBERG PROCEED R51 TO FRANKFORD PROCEED AND TURN RIGHT TO N3 TO WARDEN. FROM WARDEN TURN RIGHT TO R103 AND TURN RIGHT R103 AND TURN TO R31 TO VERDE TURN RIGHT TO R34 TO NEWCASTLE ON INTERSECTION TURN RIGHT TO ALLEN STREET TURN RIGHT TO KIRKLAND ROAD TURN RIGHT TO VORTREKKER STREET AND TURN TO NIGHT TO REMCASTLE ERMINUS.				
12.2	2100F52100F500	0047716 - OSIZWENI TO NEWCASTLE			
	<ul> <li>(A) OSIZWENI TAXI ASSOCIATION ROUTES TO NEWCASTLE STARTING POINTS</li> <li>1. FROM SECTION C OSIZWENI (BOB'S SHOPPING COMPLEX).</li> <li>(A) TURN LEFT TO KHUZANI SHOPPING COMPLEX ON THE INTERSECTIONTURN LEFT TO MSOMI, PROCEED AND TURN RIGHT TO MAKHANYA ROAD, PROCEED TILL INTERSECTION AND TURN RIGHT FIVE STAR SHOPPINGCENTRE, TURN LEFT TO XOLANI HIGH SCHOOL ROAD, PROCEED TILLINTERSECTION AND TURN RIGHT TO EMPOMPINI CENTRE THEN TURNLEFT TO (R34) NEWCASTLE ROAD.</li> <li>(B) TURN RIGHT TO LONG HOMES AREA, PROCEED AND TURN LEFT TO TOPRANK, PROCEED UNTIL VALLEY CAFE INTERSECTION AND TURN RIGHT POLICE STATION ROAD AND ON THE INTERSECTION TURN LEFT TO WARD SIX, ZAMAZAMA, PROCEED TILL MAKHASANA INTERSECTION AND TURN RIGHT POLICE STATION ROAD AND ON THE INTERSECTION TURN LEFT TOWARD SIX, ZAMAZAMA, PROCEED TILL MAKHASANA INTERSECTION AND TURN RIGHT POLICE STATION ROAD AND ON THE INTERSECTION TURN LEFT TOWARD SIX, ZAMAZAMA, PROCEED TILL MAKHASANA INTERSECTION AND TURN RIGHT POLICE STATION ROAD AND ON THE INTERSECTION TURN LEFT TOWARD SIX, ZAMAZAMA, PROCEED TILL MAKHASANA INTERSECTION AND TURN RIGHT POLICE STATION ROAD AND ON THE INTERSECTION TURN LEFT TOWARD SIX, ZAMAZAMA, PROCEED TILL MAKHASANA INTERSECTION AND TURN RIGHT POLICE STATION ROAD AND TURN LEFT TO EMPOMPINI, TURN LEFT TOWARD SIX, ZAMAZAMA, PROCEED TILL MAKHASANA INTERSECTION AND TURN RIGHT POLICE STATION ROAD AND TURN LEFT TO EMPOMPINI, TURN LEFT TOWARD SIX, ZAMAZAMA, PROCEED TILL WALLEY CAFE INTERSECTION, PROCEED ILL MAKHASANA INTERSECTION TURN LEFT AND TURN RIGHT TOTOP RANK, PROCEED TILL VALLEY CAFE INTERSECTION, PROCEED ILL PROCEED TO OSIZWENI HIGH SCHOOL TURN LEFT AND TURN RIGHT TOTOP RANK, PROCEED TILL VALLEY CAFE INTERSECTION, PROCEED ILL EGAGASINI GENERAL DEALER, PHUMLA MOASHI GENERAL DEALER, MAKHASANA GENERAL DEALER PROCEED AND TURN LEFT TO EMPOMPINIARE AND TURN LEFT TO (R34)NEWCASTLE ROAD.</li> </ul>				
	(A) PROCEED FI	ROM MATHUKUSA INTERSECTION WITH (R34	4) NEWCASTLEROAD TIL	L N11 (NATIONAL ROAD)TURN TO LEFT TO N11 THEN TURNRIGHT	
	RETURN. (B) PROCEED FI	ROM MATHUKUSA INTERSECTION WITH (R34	I) NEWCASTLEROAD TIL	RIGHT TO VOORTREKKER AND TO TONEWCASTLE TERMINUS AND L INTERSECTION TURN RIGHT TO N11 (NATIONAL ROAD)	
	ROAD, ALLEN ST TERMINUS AND CONDITIONS: N	REET AND TURN LEFT TO EITHERMURCHIS RETURN ALONG THE RESERVE ROUTE TOO O PICKING UP OR DROPPING OFF ON THE N	ON OR KIRKLAND STRE DSIZWENI. 34 AND N11.	TO THE THIRD INTERSECTION AND TURN RIGHT TOLADYSMITH ET TURN RIGHT TO VOORTREKKER ROADTO NEWCASTLE	
12.3	2100F52100F500	0047717 - NEWCASTLE SUBURBS (EMAKHISI	NI) TO NEWCASTLE		
	POINT NEWCAS DRAKENSBERG TO VON ECK ST INTERSECTION	TLE TERMINUS FROM TERMINUS TURN LEF ROAD INTERSECTION AND TURN RIGHT TO REET, TURN LEFT TO AQUA-MARINE STREE	T TO VOORTREKKER RO DRAKENSBERG ROAD, T AND TURN RIGHT TO ARDWICK STREET INTE	DED AND OFF-LOADED ANYWHERE AT THEIR REQUEST.STARTING DAD AND TURN LEFT TO ALLEN STREET, PROCEED UNTIL PROCEED AND TURN LEFT TO TUGELA DRIVE AND TURN RIGHT AMETHYS STREET TURN RIGHT TO DRAKENSBERG ROAD, ON THE RSECTION AND TURN RIGHT TO MURCHISON ON THE SECOND LE TERMINUS.	
12.4	2100F52100F500	0047719 - OSIZWENI TO NEWCASTLE			
	RÓAD TILL ALBE TURN LEFT TO S WESSEL DRIVE NEAR CEMETEF MURCHISON ST VOORTREKKER (B) (I)PROCEED TO LADYSMITH AND RETURN. (II)PROCEED FR PROCEED TILL	ERT WESSEL DRIVE ON THE THIRD INTERSE STEPHENSON STREET, PROCEED TILL INTE! INTERSECTION,THEN TURN RIGHT TO FARA 3Y AND TURN LEFT TO VAN DER BIJLROAD A REET ON SECOND INTERSECTION TURN RIG ROAD AND PROCEED TILL NEWCASTLE TEF FROM MATHUKUSA INTERSECTION WITH (R ROAD, ALLEN STREET AND TURN LEFT TOK IOM MATHUKUSA INTERSECTION WITH (R34) THE LEFT OFF-RAMP TO ALBERT WESSEL DI TREET AND TURN LEFT TO EITHER MURCHIS	CTION TURN RIGHT TO RSECTION AND TURN LI DAY STREET AND TURN IND TURN RIGHT TO HA 3HT TO ALLEN STREET RMINUS AND RETURN T 34) NEWCASTLEROAD IRKLAND STREET TURN ) NEWCASTLE ROAD TIL RIVE AND PROCEED TO	HT TO NEWCASTLE INDUSTRIAL, PROCEED WITH ASIPHEPHE DIESEL STREET AND TURN RIGHT TO GUTENBERG ROAD AND FT TO MARCONI DRIVE, PROCEED AND TURN RIGHT TO ALBERT NRIGHT TO INDUSTRIA STREET, PROCEED TILL INTERSECTION ROWICK STREET TURN LEFT TO EITHER HARDING STREET OR AND TURN LEFT TO KIRKLAND STREET AND TURN RIGHT TO O OSIZWENI. TILL N11 (NATIONAL ROAD) TURN LEFT TO N11 THEN TURNRIGHT RIGHT TO VOORTREKKER ROAD AND TO NEWCASTLE TERMINUS L INTERSECTION TURN RIGHT TO N11 (NATIONAL ROAD) AND THE THIRD INTERSECTION AND TURN RIGHT TO LADYSMITH EET, TURN RIGHT TO VOORTREKKER ROAD TO NEWCASTLE	
12.5	FROM SIZWE TA ALONG LADYSM ALONG KERK S	1ITH ROAD,LEFT INTO R23 RIGHT INTO UTRE TREET TO THE STATION TAXI RANK IN VRYH R AGREEMENT RESTRICTION : BETWEEN NE	CHT ROAD RIGHT INTO IEID AND RETURN OVER	IURCHISON STREET RIGHT INTO ALLEN STREET CONTINUE R34 LEFT AT BLOOD RIVER TO R34 INTO VRYHEID CONTINUE I THE SAME ROUTE.TIME TABLE : AS AND WHEN REQUIRED D NO PERSONS WILL BEPICKED UP AND ALSO BETWEEN VRYHEID	

1		transport	0.4.75775
		transport	GAZETTE
Sh		Department: Transport	LGKZNG49-2023-MAR
	And and a summer of the second s	Province of KwaZulu-Natal	REGION: ALL
12.6	2100F52100F600	0047718 - OSIZWENI TO KWAMDAKANE	
	MOVE BETWEEN CROSS MBABAN	N MAFAHLAWANE AND (42) OR INVERNE NE RIVER NEAR SPOOKMILL FARM AND I	EKKERWATER AREA TILL YOU CROSS THE BRIDGE OF NTENDEKA RIVER. CONTINUE AND SS AREA. PROCEED TILL SKRAAM AREA NEAR RAMLAN STORE AND PROCEED TILL YOU PROCEED TILL SPRINGBOKLAAGTE, PROCEED TILL BLACKBANK PRIMARY SCHOOL, SCHOOL, PROCEED TILL ANNIEVALE AREA TILL MDAKANE TERMINUS AND BACK TO
12.7	2202BQ1100171	0189156 - NEWCASTLE TO BENONI	
	LONG DISTANCI	E NEWCASTLE TO BENONI AND BACK ST	TARTING POINT
	LEFT TO ALLEN VOLKRUST). FR AND TURN RIGH PROCEED TILL I IN HEIDELBERG ERMELO ROAD. TURN RIGHT TO R51 TO BENONI TO HARPUR EVI RIGHT TO LIVEF LEFT TO COMMI	STREET. PROCEED TILL OFF-RAMP AND OM N11 PROCEED TILL LANGSNEK STRI IT TO R23 TO STANDERTON (NO PICKIN- HANDEL STREET AND PROCEED TILL LC ), R42 PAST NIGEL, R51 TO SPRINGS, PF PROCEED TILL SECOND AVENUE TURN FIRST STREET AND TURN RIGHT TO SE AND TURN RIGHT TO PAUL KRUGER AN E STREET AND TURN RIGHT TO BENONI RPOOL ROAD AND TURNLEFT TO LANCA ISSIONER STREET AND TURN LEFT TO X	NUS TURN LEFT TO VOORTREKKER STREET AND TURN LEFT TO KIRKLAND STREET AND TURN D TURN LEFT TO N11 (NATIONAL ROAD) TO VOLKSRUST (NO PICKING UP OR DROPPING OFF IN EET, VOLKSRUST. PROCEED TILL JOUBERT STREET AND TURN LEFT TO DAN PIENAAR STREET G UP OR DROPPING OFF IN STANDERTON). PROCEED TILL BOTHA STREET, STANDERTON. MBARD STREET AND TURN LEFT TO R23 TO HEIDELBERG (NO PICKING UP OR DROPPING OFF ROCEED AND TURN LEFT TO N17 AND TURN LEFT TO R29 TO SPRINGS AND TURN LEFT TO I RIGHT TO SPRINGS TAXI RANK (DROP OFF ON FORWARD JOURNEY ONLY). FROM THERE COND STREET AND TURN LEFT TO FOURTH AVENUE AND PROCEED TILL R29. PROCEED TILL ID TURN LEFT TO MAIN REEF ROAD AND TURN LEFT TO WILSTEARD AVENUE AND TURN LEFT STATION TAXI RANK. FROM BENONI STATION TAXI RANK TURN TO LUTON ROAD AND TURN STER ROAD, TURN RIGHT TO BIRMINGHAM ROAD TURN RIGHT TO LINCOLN STREET TURN VAN DYK ROAD. TURN RIGHT TO BARRY MARAIS ROAD AND TURN RIGHT TO R23 TO JOURNEY VIA HEIDELBERG, STANDERTON, VOLKSRUST.
12.8	2202BQ2100F50	0189159 - NEWCASTLE TO NEWCASTLE	SUBURBS (EMAKHISINI)
	AND TURN RIGH AQUA-MARINE S ROAD, PROCEE VOORTREKKER	IT TO DRAKENSBERG ROAD, PROCEED STREET AND TURN RIGHT TO AMETHYS	
12.9	2202BQ2202BQ0	00050320 - NEWCASTLE TO BENONI	
	OFF-RAMP AND LANGSNEK STR STANDERTON (I AND PROCEED NIGEL, R51 TO S SECOND AVENU AND TURN RIGH RIGHT TO PAUL AND TURN RIGH AND TURN LEFT STREET AND TU	TURN LEFT TO N11 (NATIONAL ROAD) T EET, VOLKSRUST. PROCEED TILL JOUB NO PICKING UP OR DROPPING OFF IN S TILL LOMBARD STREET AND TURN LEFT SPRINGS, PROCEED AND TURN LEFT TO JE TURN RIGHT TO SPRINGS TAXI RANK IT TO SECOND STREET AND TURN LEFT KRUGER AND TURN LEFT TO MAIN REE IT TO BENONI STATION TAXI RANK. FRO TO LANCASTER ROAD, TURN RIGHT TO	ET AND TURN LEFT TO KIRKLAND STREET AND TURN LEFT TO ALLEN STREET. PROCEED TILL O VOLKSRUST (NO PICKING UP OR DROPPING OFF IN VOLKRUST). FROM N11 PROCEED TILL ERT STREET AND TURN LEFT TO DAN PIENAAR STREET AND TURN RIGHT TO R23 TO TANDERTON). PROCEED TILL BOTHA STREET, STANDERTON. PROCEED TILL HANDEL STREET TO R23 TO HEIDELBERG (NO PICKING UP OR DROPPING OFF IN HEIDELBERG), R42 PAST N17 AND TURN LEFT TO R29 TO SPRINGS AND TURN LEFT TO ERMELO ROAD. PROCEED TILL (DROP OFF ON FORWARD JOURNEY ONLY). FROM THERE TURN RIGHT TO FIRST STREET TO FOURTH AVENUE AND PROCEED TILL R29. PROCEED TILL R51 TO BENONI AND TURN FROAD AND TURN LEFT TO WILSTEARD AVENUE AND TURN LEFT TO HARPUR EVE STREET M BENONI STATION TAXI RANK TURN TO LUTON ROAD AND TURN LEFT TO COMMISSIONER HT TO BARRY MARAIS ROAD AND TURN RIGHT TO R23 TO HEIDELBERG, RETURN VIA SAME NDERTON, VOLKSRUST.
12.10	2202BS2100F500	0050319 - OSIZWENI TO NEWCASTLE	
	FROM SECTION	C OSIZWENI (BOB?S SHOPPING COMPL	EX).
	ROUTES		
	PROCEED TILL I INTERSECTION (B) TURN RIGHT TO POLICE STA TURN RIGHT, PF (C) PROCEED TO EGAGASINI GEN	INTERSECTION AND TURN RIGHT TO FIV AND TURN RIGHT TO EMPOMPINI CENT TO LONG HOMES AREA, PROCEED AND TION ROAD AND ON THE INTERSECTION ROCEED AND TURN LEFT TO EMPOMPIN O OSIZWENI HIGH SCHOOL TURN LEFT	HE INTERSECTION TURN LEFT TO MSOMI, PROCEED AND TURN RIGHT TO MAKHANYA ROAD, /E STAR SHOPPING CENTRE, TURN LEFT TO XOLANI HIGH SCHOOL ROAD, PROCEED TILL RE THEN TURN LEFT TO (R34) NEWCASTLE ROAD. ) TURN LEFT TO TOP RANK, PROCEED UNTIL VALLEY CAFÉ INTERSECTION AND TURN RIGHT ) TURN LEFT TO WARD SIX, ZAMAZAMA, PROCEED TILL MAKHASANA INTERSECTION AND II, TURN LEFT TO (R34) NEWCASTLE ROAD. AND TURN RIGHT TO TOP RANK, PROCEED TILL VALLEY CAFÉ INTERSECTION, PROCEED TILL RAL DEALER, MAKHASANA GENERAL DEALER, PROCEED AND TURN LEFT TO EMPOMPINI
	TO NEWCASTLE	Ξ.	
	TO LADYSMITH AND RETURN. B) PROCEED FR PROCEED TILL ROAD, ALLEN S TERMINUS AND	ROAD, ALLEN STREET AND TURN LEFT ROM MATHUKUSA INTERSECTION WITH ( THE LEFT OFF-RAMP TO ALBERT WESSI	
12.11		0151424 - OSIZWENI TO UTRECHT	
	NEWCASTLE TE	RMINUS TO SURBURBS (MAKHISHINI).	
	TO ALLEN STRE DRIVE AND TUR DRAKENSBURG MURCHISION RO (B). ON DRAKEN	ET PROCEED TILL DRAKENSBERG ROAL IN RIGHT TO VON ECK STREET, TURN LE ROAD ON THE INTERSECTION TURN TO JAD ON THE SECOND INTERSECTION T ISBERG INTERSECTION TURN RIGHT TO	AND TURN LEFT TO KIRKLAND STREET AND PROCEED TILL INTERSECTION AND TURN LEFT D INTERSECTION AND LEFT TO DRAKENSBERG ROAD PROCEED AND TURN LEFT TO TUGELA EFT TO AQUAMARINE STREET AND TURN RIGHT TO AMETHYS AND TURN RIGHT TO O VICTORIA ROAD PROCEED TILL HARDWICK STREET INTERSECTION A ND TURN RIGHT TO URN RIGHT TO VOORTREKKER STREET PROCEED TILL NEWCASTLE TERMINUS AND RETURN. DRAKENSBERG ROAD AND PROCEED BETWEEN BARRY HERTZOG PARK AND MAJUBA PARK ND OD DRAKENSBERG ROAD AND RETURN TO TERMINUS.

		<b>transport</b> Department: Transport Province of KwaZulu-Natal	<b>GAZETTE</b> LGKZNG49-2023-MAR REGION: ALL
12.12	FROM TOP RAN MAFAHLAWANE TO MOVE BETW	AND KWA MHLABA AREA AND PROCEE	KERWATER AREA TILL YOU CROSS NTENDEKA RIVER PROCEED TO MOVE BETWEEN D TILL SKAAN AREA VIA RAMLAAN STORE TILL YOU CROSS MBABANE RIVER AND PROCEED GTE PROCEED TILL BLACKBANL SCHOOL AREA, FAIRBREEZE EMFUNDWENI AREA PROCEED
12.13	FROM SECTION MSOMI PROCEE HIGH SCHOOL, STRAIGHT TO S PROCEED TILL I INTERSECTION AND TURN LEFT SHOPPING COM AREA AND PRO MAGISTRATC (B). ON MADADE INTERSECTION TILL INTERSECTION TILL INTERSECTION PROCEED VIA M INTERSECTION BETWEEN SECT RETURN TO OSI	ED AND TURN RIGHT TO KWA ? MAKHAN PROCEED TILL INTERSECTIO AND TURI EVENTIEN, THEKU NINE MILES AND PR NDUSTRIAL AREA SECTION AND PROC AND TURN LEFT TO SECTION 6 BOUND TO AMAZULU HIGH SCHOOL ROAD AN IPLEX ON THE INTERSECTION TURN RIG CEED TILL CLINC INTERSECTION AND DAD AND PROCEED TILL MAGISTRATE . SMI JONDUSTRIAL AREA INTERSECTION AND TURN LEFT TO MADADENI HOSPI AND TURN LEFT TO CHECKERS ROAD . TON AND TURN LEFT TO MAGISTRATE . YTERSECTION TURN RIGHT TO BLAAWE TURN LEFT TO SECTION 7 ROAD PROC TURN LEFT TO SECTION 7 ROAD PROC TON 2 AND 3 ROAD PROCEED TILL INTE ZWENI.	TURN LEFT TO MADADENI BOUNDARY ROAD AND PROCEED TILL MADADENI HOSPITAL ITAL AND PROCEED TILL ZENZELE COMPLEX INTERSECTION AND PROCEED TILL AND PROCEED TILL CLINIC INTERSECTION AND TURN LEFT BETWEEN SECTION 2 AND 3 ROAD
12.14	FROM OSIZWEN INTERSECTION BETWEEN SECT	AND TUN TO TOP RANK AND PROCEED TON E AND D PROCEED VIA CJB SHOPF	HOPRITE STORE) TURN LEFT TO POLICE STATION AND PROCEED TILL VALLEY CAFÉ AND TURN RIGHT AND MOVE BETWEEN LONGHOMES TO OSIZWENI HIGH SCHOOL PROCEED ING COMPLEX PROCEED AND TURN RIGHT TO FULATHELA AREA PROCEED VIA INVERNESS IA KWA ? MHLABA ROAD AND PROCEED TILL KWA ? MHLABA AREA AND RETURN TO OSIZWENI.

		transport		CA7ETTE
2		Department:		GAZETTE
		Transport		LGKZNG49-2023-MAR
	ANALYSING SALAR	Province of KwaZulu-Natal		REGION: ALL
1)	Application Nur	nber: APP0151869	2)	Gazette Number: LGKZNG49-2023-MAR
3)	Applicant: NM N ID NO. 80110458		4)	Applicant Address: P.O BOX 940
		SIZWENI TAXI ASSOCIATION		NEWCATLE 2940
5)	Existing Licenc ID NO. NOT APP	e Holder: NOT APPLICABLE PLICABLE	6)	Existing Licence Holder Address: NOT APPLICABLE
7)	Type of application	tion: NEW OPERATING LICENCE	8)	Operating Licence Number: NOTAVAILABLE
9)	Vehicle Type: N		10)	1 X 15 (SEATED) + 0 (STANDING)
11)	Region: AMAJU			
12.1		0151428 - NEWCASTLE TO BENONI		AND STREET AND PROCEED TILL INTERSECTION AND TURN LEFT
	PROCEED TILL STREET IN STAI KOC STREET AN R29 TO SPRING TO FIRST STRE BENONI AND TU HARPUREVA ST LIVERPOOL RO. TO COMMISSIO R51 TO FRANKF TO R31 TOP VEI	JOUBERT STREET AND TURN LEFT TO DAN PIENAAR NDERTON, PROCEED TILL HANDER STREET AND PRO IN TURN LEFT TO BOUMANN STREET AND TURN LEF' S AND TURN RIGHT TO SECOND STREET AND TURN IRN RIGHT TO PAUL KRUGER AND TURN LEFT TO MAI REET AND TURN RIGHT TO BENONI RANK NEAR THE AD AND TURN LEFT TO LANCHESTER ROAD, TURN RII NER STREET, TURN LEFT VAN DYK, TURN RIGHT TO ORD PROCEED AND TURN RIGHT TO N3 TO WARDEN	STREET AND T CCEED TILL LON T TO R50 TO LE SECOND AVEN LEFT TO FOUP IN REEF ROAD STATION FROM GHT TO BIRMIN 3ARRY MARIAS I. FROM WARDE ECTION TURN	INAL ROAD PROCEED TILL LANGSNEK STREET IN VOLKSRUST, URN RIGHT TO R23 TO STANDERTON PROCEED TILL BOTHA MBARD STREET AND TURN LEFT TO R23 TO HEILDBERG TURN TO ANDRA. PROCEED AND TURN LEFT TO N17 AND TURN LEFT TO IUE AND TURN RIGHT TO TAXI ? RANK FROM THERE TURN RIGHT ITH AVENUE. PROCEED TILL R29 AND PROCEED TILL R51 TO AND TURN LFT TO WILSTAERD AVENUE TURN LEFT TO M BENONI TURN RIGHT TO LITON ROAD AND TURN RIGHT TO IGHAM ROAD AND TURN RIGHT TO LITON ROAD AND TURN LEFT ROAD AND TURN RIGHT TO R23 TO HEILDBERG PROCEED TILL EN TURN RIGHT TO R103 AND TURN RIGHT RIGHT TO ALLEN STREET TURN RIGHT TO KIRKLAND ROAD AND IUS.
12.2	2100F52100F500	0047716 - OSIZWENI TO NEWCASTLE		
	1. FROM SECTION (A) TURN LEFT ROAD, PROCEEN TILLINTERSECT (B) TURN RIGHT POLICE STATION RIGHT, PROCEED (C) PROCEED T EGAGASINI GET	D TILL INTERSECTION AND TURN RIGHT FIVE STAR SH ION AND TURN RIGHT TO EMPOMPINI CENTRE THEN TO LONG HOMES AREA, PROCEED AND TURN LEFT N ROAD AND ON THE INTERSECTION TURN LEFT TOW D AND TURN LEFT TO EMPOMPINI, TURN LEFT TO(R3) O OSIZWENI HIGH SCHOOL TURN LEFT AND TURN RIC	TIONTURN LEF HOPPINGCENTI TURNLEFT TO TO TOPRANK,P VARD SIX, ZAM, 4)NEWCASTLE GHT TOTOP RA	ROCEED UNTIL VALLEY CAFE INTERSECTION AND TURN RIGHTTO AZAMA, PROCEED TILL MAKHASANA INTERSECTION ANDTURN
	TO NEWCASTLE			
	TÓ LADYSMITH RETURN. (B) PROCEED FI ANDPROCEED ROAD,ALLEN ST TERMINUS AND	ROAD, ALLEN STREET AND TURN LEFT TOKIRKLAND ROM MATHUKUSA INTERSECTION WITH (R34) NEWCA TILL THE LEFT OFF-RAMP TO ALBERT WESSEL DRIVE	STREET TURN STLEROAD TIL ANDPROCEED RKLAND STREE	L N11 (NATIONAL ROAD)TURN TO LEFT TO N11 THEN TURNRIGHT RIGHT TO VOORTREKKER AND TO TONEWCASTLE TERMINUS AND L INTERSECTION TURN RIGHT TO N11 (NATIONAL ROAD) TO THE THIRD INTERSECTION AND TURN RIGHT TOLADYSMITH ET TURN RIGHT TO VOORTREKKER ROADTO NEWCASTLE
12.3	2100F52100F500	0047717 - NEWCASTLE SUBURBS (EMAKHISINI) TO NE	WCASTLE	
	POINT NEWCAS DRAKENSBERG TO VON ECK ST INTERSECTION	TLE TERMINUS FROM TERMINUS TURN LEFT TO VOO ROAD INTERSECTION AND TURN RIGHT TO DRAKEN REET, TURN LEFT TO AQUA-MARINE STREET AND TU	ORTREKKER RO SBERG ROAD, I IRN RIGHT TO A K STREET INTEI	DED AND OFF-LOADED ANYWHERE AT THEIR REQUEST.STARTING IAD AND TURN LEFT TO ALLEN STREET, PROCEED UNTIL PROCEED AND TURN LEFT TO TUGELA DRIVE AND TURN RIGHT IMETHYS STREET TURN RIGHT TO DRAKENSBERG ROAD, ON THE RSECTION AND TURN RIGHT TO MURCHISON ON THE SECOND LE TERMINUS.
12.4	2100F52100F500	0047719 - OSIZWENI TO NEWCASTLE		
	RÓAD TILL ALBÍ TURN LEFT TO WESSEL DRIVE NEAR CEMETEF MURCHISON ST VOORTREKKER (B) (I)PROCEED TO LADYSMITH AND RETURN. (II)PROCEED FF PROCEED TILL	ERT WESSEL DRIVE ON THE THIRD INTERSECTION TU STEPHENSON STREET, PROCEED TILL INTERSECTION INTERSECTION, THEN TURN RIGHT TO FARADAY STR AV AND TURN LEFT TO VAN DER BIJLROAD AND TURN REET ON SECOND INTERSECTION TURN RIGHT TO A ROAD AND PROCEED TILL NEWCASTLE TERMINUS A FROM MATHUKUSA INTERSECTION WITH (R34) NEWCA ROAD, ALLEN STREET AND TURN LEFT TOKIRKLAND IOM MATHUKUSA INTERSECTION WITH (R34) NEWCA THE LEFT OFF-RAMP TO ALBERT WESSEL DRIVE AND TREET AND TURN LEFT TO EITHER MURCHISON OR K	JRN RIGHT TO I N AND TURN LE LEET AND TURN I RIGHT TO HAR LLEN STREET A ND RETURN TO CASTLEROAD T STREET TURN STLE ROAD TILI PROCEED TO	HT TO NEWCASTLE INDUSTRIAL, PROCEED WITH ASIPHEPHE DIESEL STREET AND TURN RIGHT TO GUTENBERG ROAD AND FFT TO MARCONI DRIVE, PROCEED AND TURN RIGHT TO ALBERT I RIGHT TO INDUSTRIA STREET, PROCEED TILL INTERSECTION RDWICK STREET TURN LEFT TO EITHER HARDING STREET OR ND TURN LEFT TO KIRKLAND STREET AND TURN RIGHT TO O OSIZWENI. ILL N11 (NATIONAL ROAD) TURN LEFT TO N11 THEN TURNRIGHT RIGHT TO VOORTREKKER ROAD AND TO NEWCASTLE TERMINUS L INTERSECTION TURN RIGHT TO N11 (NATIONAL ROAD) AND THE THIRD INTERSECTION AND TURN RIGHT TO LADYSMITH EET, TURN RIGHT TO VOORTREKKER ROAD TO NEWCASTLE
12.5	FROM SIZWE TA ALONG LADYSM ALONG KERK S	1ITH ROAD,LEFT INTO R23 RIGHT INTO UTRECHT ROA TREET TO THE STATION TAXI RANK IN VRYHEID AND I R AGREEMENT RESTRICTION : BETWEEN NEWCASTL	D RIGHT INTO RETURN OVER	URCHISON STREET RIGHT INTO ALLEN STREET CONTINUE R34 LEFT AT BLOOD RIVER TO R34 INTO VRYHEID CONTINUE THE SAME ROUTE.TIME TABLE : AS AND WHEN REQUIRED D NO PERSONS WILL BEPICKED UP AND ALSO BETWEEN VRYHEID

		transport	CAZETTE
235		transport Department:	GAZETTE
R		Transport	LGKZNG49-2023-MAR
	ANNUAR SANA	Province of KwaZulu-Natal	REGION: ALL
12.6	2100F52100F600	0047718 - OSIZWENI TO KWAMDAKANE	
	MOVE BETWEEN CROSS MBABAN	N MAFAHLAWANE AND (42) OR INVERNESS NE RIVER NEAR SPOOKMILL FARM AND PR	XERWATER AREA TILL YOU CROSS THE BRIDGE OF NTENDEKA RIVER. CONTINUE AND AREA. PROCEED TILL SKRAAM AREA NEAR RAMLAN STORE AND PROCEED TILL YOU DCEED TILL SPRINGBOKLAAGTE, PROCEED TILL BLACKBANK PRIMARY SCHOOL, DHOOL, PROCEED TILL ANNIEVALE AREA TILL MDAKANE TERMINUS AND BACK TO
12.7	2100F52207J510	189161 - NEWCASTLE TO VRYHEID	
	ALONG LADYSM ALONG KERK ST TIME TABLE : AS TARIFF : AS PEF	IITH ROAD, LEFT INTO R23 RIGHT INTO UTI TREET TO THE STATION TAXI RANK IN VRY \$ AND WHEN REQUIRED } AGREEMENT	XER STREET LEFT INTO MURCHISON STREET RIGHT INTO ALLEN STREET CONTINUE RECHT ROAD RIGHT INTO R34 LEFT AT BLOOD RIVER TO R34 INTO VRYHEID CONTINUE HEID AND RETURN OVER THE SAME ROUTE. PERSONS WILL BE PICKED UP AND ALSO BETWEEN VRYHEID AND NEWCASTLE.
12.8		0189156 - NEWCASTLE TO BENONI	
	LONG DISTANCI	E NEWCASTLE TO BENONI AND BACK STAP	ITING POINT
12.0	LEFT TO ALLEN VOLKRUST). FR AND TURN RIGH PROCEED TILL I IN HEIDELBERG ERMELO ROAD. TURN RIGHT TO AS1 TO BENONI TO HARPUR EVI RIGHT TO LIVEF LEFT TO COMMI HEIDELBERG, R	STREET. PROCEED TILL OFF-RAMP AND T OM N11 PROCEED TILL LANGSNEK STREE T TO R23 TO STANDERTON (NO PICKING L HANDEL STREET AND PROCEED TILL LOMI ), R42 PAST NIGEL, R51 TO SPRINGS, PRO PROCEED TILL SECOND AVENUE TURN RI FIRST STREET AND TURN RIGHT TO SEC AND TURN RIGHT TO PAUL KRUGER AND E STREET AND TURN RIGHT TO BENONI ST POOL ROAD AND TURNLEFT TO LANCAST SSIONER STREET AND TURN LEFT TO VAN ETURN VIA SAME ROADS AS FORWARD JC	S TURN LEFT TO VOORTREKKER STREET AND TURN LEFT TO KIRKLAND STREET AND TURN JRN LEFT TO N11 (NATIONAL ROAD) TO VOLKSRUST (NO PICKING UP OR DROPPING OFF IN T, VOLKSRUST. PROCEED TILL JOUBERT STREET AND TURN LEFT TO DAN PIENAAR STREET PO RD ROPPING OFF IN STANDERTON). PROCEED TILL BOTHA STREET, STANDERTON. BARD STREET AND TURN LEFT TO R23 TO HEIDELBERG (NO PICKING UP OR DROPPING OFF SEED AND TURN LEFT TO N17 AND TURN LEFT TO R29 TO SPRINGS AND TURN LEFT TO GIT TO SPRINGS TAXI RANK (DROP OFF ON FORWARD JOURNEY ONLY). FROM THERE DND STREET AND TURN LEFT TO FOURTH AVENUE AND PROCEED TILL R29. PROCEED TILL TURN LEFT TO MAIN REEF ROAD AND TURN LEFT TO WILSTEARD AVENUE AND TURN LEFT ATION TAXI RANK. FROM BENONI STATION TAXI RANK TURN TO LUTON ROAD AND TURN LEFT DID STREET TO HINN MEHT TO BIRMINGHAM ROAD TURN RIGHT TO LINCOLN STREET TURN I DYK ROAD. TURN RIGHT TO BARRY MARAIS ROAD AND TURN RIGHT TO R23 TO URNEY VIA HEIDELBERG, STANDERTON, VOLKSRUST.
12.9		0189159 - NEWCASTLE TO NEWCASTLE SU	
	AND TURN RIGH AQUA-MARINE S ROAD, PROCEE	IT TO DRAKENSBERG ROAD, PROCEED AN STREET AND TURN RIGHT TO AMETHYS ST	ID TURN LEFT TO ALLEN STREET, PROCEED UNTIL DRAKENSBERG ROAD INTERSECTION D TURN LEFT TO TUGELA DRIVE AND TURN RIGHT TO VON ECK STREET, TURN LEFT TO REET TURN RIGHT TO DRAKENSBERG ROAD, ON THE INTERSECTION TURN TO VICTORIA AND TURN RIGHT TO MURCHISON ON THE SECOND INTERSECTION TURN RIGHT TO MINUS.
12.10			ED ANYWHERE AT THEIR REQUEST.
12.10	FROM TERMINU OFF-RAMP AND LANGSNEK STR STANDERTON (I AND PROCEED NIGEL, R51 TO S SECOND AVENU, AND TURN RIGH RIGHT TO PAUL AND TURN RIGH AND TURN RIGH STREET AND TU	TURN LEFT TO N11 (NATIONAL ROAD) TO EET, VOLKSRUST. PROCEED TILL JOUBER NO PICKING UP OR DROPPING OFF IN STAI TILL LOMBARD STREET AND TURN LEFT TO PRINGS, PROCEED AND TURN LEFT TO N IE TURN RIGHT TO SPRINGS TAXI RANK (D IT TO SECOND STREET AND TURN LEFT TO KRUGER AND TURN LEFT TO MAIN REEF F IT TO BENONI STATION TAXI RANK. FROM TO LANCASTER ROAD, TURN RIGHT TO B	AND TURN LEFT TO KIRKLAND STREET AND TURN LEFT TO ALLEN STREET. PROCEED TILL /OLKSRUST (NO PICKING UP OR DROPPING OFF IN VOLKRUST). FROM N11 PROCEED TILL T STREET AND TURN LEFT TO DAN PIENAAR STREET AND TURN RIGHT TO R23 TO NDERTON). PROCEED TILL BOTHA STREET, STANDERTON. PROCEED TILL HANDEL STREET D R23 TO HEIDELBERG (NO PICKING UP OR DROPPING OFF IN HEIDELBERG), R42 PAST 7 AND TURN LEFT TO R29 TO SPRINGS AND TURN LEFT TO ERMELO ROAD. PROCEED TILL RCP OFF ON FORWARD JOURNEY ONLY). FROM THERE TURN RIGHT TO FIRST STREET D R04 AND TURN LEFT TO WILSTEARD AVENUE AND TURN LEFT TO HARPUR EVE STREET SOAD AND TURN LEFT TO WILSTEARD AVENUE AND TURN LEFT TO COMMISSIONER TO BARRY MARAIS ROAD AND TURN RIGHT TO R23 TO HEIDELBERG, RETURN VIA SAME STATION TAXI RANK TURN TO LURON STREET TURN LEFT TO COMMISSIONER TO BARRY MARAIS ROAD AND TURN RIGHT TO R23 TO HEIDELBERG, RETURN VIA SAME STATION, VOLKSRUST.
12.11	2202BS2100F500	0050319 - OSIZWENI TO NEWCASTLE	
	FROM SECTION	C OSIZWENI (BOB?S SHOPPING COMPLEX	).
	PROCEED TILL I INTERSECTION (B) TURN RIGHT TO POLICE STA TURN RIGHT, PP (C) PROCEED TO EGAGASINI GEN	NTERSECTION AND TURN RIGHT TO FIVE AND TURN RIGHT TO EMPOMPINI CENTRE TO LONG HOMES AREA, PROCEED AND T TION ROAD AND ON THE INTERSECTION TI ROCEED AND TURN LEFT TO EMPOMPINI, T O OSIZWENI HIGH SCHOOL TURN LEFT AN	INTERSECTION TURN LEFT TO MSOMI, PROCEED AND TURN RIGHT TO MAKHANYA ROAD, STAR SHOPPING CENTRE, TURN LEFT TO XOLANI HIGH SCHOOL ROAD, PROCEED TILL THEN TURN LEFT TO (R34) NEWCASTLE ROAD. JRN LEFT TO TOP RANK, PROCEED UNTIL VALLEY CAFÉ INTERSECTION AND TURN RIGHT JRN LEFT TO WARD SIX, ZAMAZAMA, PROCEED TILL MAKHASANA INTERSECTION AND URN LEFT TO (R34) NEWCASTLE ROAD. D TURN RIGHT TO TOP RANK, PROCEED TILL VALLEY CAFÉ INTERSECTION, PROCEED TILL LEALER, MAKHASANA GENERAL DEALER, PROCEED AND TURN LEFT TO EMPOMPINI
	TO NEWCASTLE		
			4) NEWCASTLE ROAD TILL N11 (NATIONAL ROAD) TURN TO LEFT TO N11 THEN TURN RIGHT KIRKLAND STREET TURN RIGHT TO VOORTREKKER ROAD AND TO NEWCASTLE TERMINUS
	AND RETURN. B) PROCEED FR PROCEED TILL ROAD, ALLEN S TERMINUS AND	OM MATHUKUSA INTERSECTION WITH (R3 THE LEFT OFF-RAMP TO ALBERT WESSEL	4) NEWCASTLE ROAD TILL INTERSECTION TURN RIGHT TO N11 (NATIONAL ROAD) AND DRIVE AND PROCEED TO THE THIRD INTERSECTION AND TURN RIGHT TO LADYSMITH ISON OR KIRKLAND STREET, TURN RIGHT TO VOORTREKKER ROAD TO NEWCASTLE OSIZWENI.
12.12	2202BS2202BQ0	0151425 - OSIZWENI TO KWA MADAKANE T	ERMINUS.
	MAFAHLAWANE TO MOVE BETW	AND KWA MHLABA AREA AND PROCEED T	WATER AREA TILL YOU CROSS NTENDEKA RIVER PROCEED TO MOVE BETWEEN ILL SKAAN AREA VIA RAMLAAN STORE TILL YOU CROSS MBABANE RIVER AND PROCEED PROCEED TILL BLACKBANL SCHOOL AREA, FAIRBREEZE EMFUNDWENI AREA PROCEED AND RETURN TO OSIZWENI.

		<b>transport</b> Department: Transport Province of KwaZulu-Natal	GAZETTE LGKZNG49-2023-MAR REGION: ALL
12.13	FROM SECTION MSOMI PROCEE HIGH SCHOOL, STRAIGHT TO S PROCEED TILLI INTERSECTION AND TURN LEFT SHOPPING COM AREA AND PRO MAGISTRATE R (B). ON MADADE INTERSECTION TILL INTERSECTION TILL INTERSECTION TILL INTERSECTION PROCEED VIA M INTERSECTION	ED AND TURN RIGHT TO KWA ? MAKHAI PROCEED TILL INTERSECTIO AND TUR EVENTIEN, THEKU NINE MILES AND PR INDUSTRIAL AREA SECTION AND PROC AND TURN LEFT TO SECTION 6 BOUNE TO AMAZULU HIGH SCHOOL ROAD AN IPLEX ON THE INTERSECTION TURN RI CEED TILL CLINIC INTERSECTION AND DAD AND PROCEED TILL MAGISTRATE ENI IPNDUSTRIAL AREA INTERSECTION AND TURN RIGHT TO MADADENI HOSF AND TURN LEFT TO CHECKERS ROAD TION AND TURN LEFT TO MAGISTRATE VTERSECTION TURN RIGHT TO BLAAW TURN LEFT TO SECTION 7 ROAD PROC IDDA SHOPPING COMPLEX AND TUR TURN RIGHT AND PROCEED TILL INTI TURN RIGHT AND PROCEED TILL INTI TON 2 AND 3 ROAD PROCEED TILL INTI	TURN LEFT TO MADADENI BOUNDARY ROAD AND PROCEED TILL MADADENI HOSPITAL ITAL AND PROCEED TILL ZENZELE COMPLEX INTERSECTION AND PROCEED TILL AND PROCEED TILL CLINIC INTERSECTION AND TURN LEFT BETWEEN SECTION 2 AND 3 ROAD
12.14	FROM OSIZWEN INTERSECTION BETWEEN SECT	AND TUN TO TOP RANK AND PROCEED TION E AND D PROCEED VIA CJB SHOP	HOPRITE STORE) TURN LEFT TO POLICE STATION AND PROCEED TILL VALLEY CAFÉ D AND TURN RIGHT AND MOVE BETWEEN LONGHOMES TO OSIZWENI HIGH SCHOOL PROCEED PING COMPLEX PROCEED AND TURN RIGHT TO FULATHELA AREA PROCEED VIA INVERNESS I/A KWA ? MHLABA ROAD AND PROCEED TILL KWA ? MHLABA AREA AND RETURN TO OSIZWENI.

		transport		CAZETTE
2		transport Department:		GAZETTE
		Transport		LGKZNG49-2023-MAR
	STATISTICS STATE	Province of KwaZulu-Natal		REGION: ALL
1)	Application Nun	nber: APP0151870	2)	Gazette Number: LGKZNG49-2023-MAR
3)	Applicant: NBM ID NO. 68090457		4)	Applicant Address: P O BOX 58766
		SIZWENI TAXI ASSOCIATION		OSIZWENI
				2953
5)	Existing Licence ID NO. NOT APP	e Holder: NOT APPLICABLE PLICABLE	6)	Existing Licence Holder Address: NOT APPLICABLE
7)	Type of applicat	ion: NEW OPERATING LICENCE	8)	Operating Licence Number: NOTAVAILABLE
9)	Vehicle Type: M Region: AMAJUI		10)	1 X 15 (SEATED) + 0 (STANDING)
11)		0151428 - NEWCASTLE TO BENONI		
12.1				AND STREET AND PROCEED TILL INTERSECTION AND TURN LEFT
	PROCEED TILL STREET IN STAT KOC STREET AN R29 TO SPRING TO FIRST STREE BENONI AND TU HARPUREVA ST LIVERPOOL ROV TO COMMISSIOI R51 TO FRANKE TO R31 TOP VER	IOÚBERT STREET AND TURN LEFT TO DAN PIENAAF NDERTON, PROCEED TILL HANDER STREET AND PRI ID TURN LEFT TO BOUMANN STREET AND TURN LEF S AND TURN LEFT TO ERMELO ROAD, PROCEED TIL ET AND TURN RIGHT TO SECOND STREET AND TURN RN RIGHT TO PAUL KRUGER AND TURN LEFT TO MA REET AND TURN RIGHT TO BENONI RANK NEAR THH AD AND TURN LEFT TO LANCHESTER ROAD, TURN R VER STREET, TURN LEFT VAN DYK, TURN RIGHT TO NARD FURN LEFT TO LANCHESTER ON TO WARDE!	REFET AND T OCEED TILL LON FT TO R50 TO LE L SECOND AVEN N LEFT TO FOUP AIN REF ROAD E STATION FRON NIGHT TO BIRMIN BARRY MARIAS N. FROM WARDE SECTION TURN	INAL ROAD PROCEED TILL LANGSNEK STREET IN VOLKSRUST, URN RIGHT TO R23 TO STANDERTON PROCEED TILL BOTHA MARD STREET AND TURN LEFT TO R23 TO HEILDBERG TURN TO ANDRA. PROCEED AND TURN LEFT TO N17 AND TURN LEFT TO IUE AND TURN RIGHT TO TAXI ? RANK FROM THERE TURN RIGHT ITH AVENUE. PROCEED TILL R29 AND PROCEED TILL R51 TO AND TURN LFT TO WILSTAERD AVENUE TURN LEFT TO A BENONI TURN RIGHT TO LITON ROAD AND TURN RIGHT TO IGHAM ROAD AND TURN RIGHT TO AUSTON LORD STREET TURN LEFT ROAD AND TURN RIGHT TO R23 TO HEILDBERG PROCEED TILL EN TURN RIGHT TO R103 AND TURN RIGHT R103 AND TURN RIGHT RIGHT TO ALLEN STREET TURN RIGHT TO KIRKLAND ROAD AND IUS.
12.2	2100F52100F500	047716 - OSIZWENI TO NEWCASTLE		
	1. FROM SECTIC (A) TURN LEFT 1 ROAD, PROCEEE TILLINTERSECT (B) TURN RIGHT POLICE STATIOI RIGHT, PROCEEI (C) PROCEED TO EGAGASINI GEN AND TURN LEFT	D TILL INTERSECTION AND TURN RIGHT FIVE STAR S ION AND TURN RIGHT TO EMPOMPINI CENTRE THEN TO LONG HOMES AREA, PROCEED AND TURN LEFT N ROAD AND ON THE INTERSECTION TURN LEFT TO D AND TURN LEFT TO EMPOMPINI, TURN LEFT TO(R: O OSIZWENI HIGH SCHOOL TURN LEFT AND TURN R IERAL DEALER, PHUMLA MOASHI GENERAL DEALER 'TO (R34)NEWCASTLE ROAD.	CTIONTURN LEF SHOPPINGCENTI N TURNLEFT TO TO TOPRANK,P WARD SIX, ZAM. 34)NEWCASTLE IGHT TOTOP RA	ROCEED UNTIL VALLEY CAFE INTERSECTION AND TURN RIGHTTO AZAMA, PROCEED TILL MAKHASANA INTERSECTION ANDTURN
	TO NEWCASTLE	ROM MATHUKUSA INTERSECTION WITH (B34) NEWC	ASTLEROAD TIL	L N11 (NATIONAL ROAD)TURN TO LEFT TO N11 THEN TURNRIGHT RIGHT TO VOORTREKKER AND TO TONEWCASTLE TERMINUS AND
	RETURN. (B) PROCEED FF ANDPROCEED T ROAD,ALLEN ST TERMINUS AND	ROM MATHUKUSA INTERSECTION WITH (R34) NEWC. ILL THE LEFT OFF-RAMP TO ALBERT WESSEL DRIVE	ASTLEROAD TIL E ANDPROCEED KIRKLAND STREE	L INTERSECTION TURN RIGHT TO N11 (NATIONAL ROAD) TO THE THIRD INTERSECTION AND TURN RIGHT TOLADYSMITH ET TURN RIGHT TO VOORTREKKER ROADTO NEWCASTLE
12.3	2100F52100F500	047717 - NEWCASTLE SUBURBS (EMAKHISINI) TO NE	EWCASTLE	
	POINT NEWCAS DRAKENSBERG TO VON ECK ST INTERSECTION	TLE TERMINUS FROM TERMINUS TURN LEFT TO VO ROAD INTERSECTION AND TURN RIGHT TO DRAKEN REET, TURN LEFT TO AQUA-MARINE STREET AND T	ORTREKKER RC NSBERG ROAD, URN RIGHT TO A K STREET INTE	DED AND OFF-LOADED ANYWHERE AT THEIR REQUEST.STARTING AD AND TURN LEFT TO ALLEN STREET, PROCEED UNTIL PROCEED AND TURN LEFT TO TUGELA DRIVE AND TURN RIGHT METHYS STREET TURN RIGHT TO DRAKENSBERG ROAD, ON THE SECTION AND TURN RIGHT TO MURCHISON ON THE SECOND LE TERMINUS.
12.4	2100F52100F500	047719 - OSIZWENI TO NEWCASTLE		
12 5	RÓAD TILL ALBE TURN LEFT TO S WESSEL DRIVE NEAR CEMETEF MURCHISON ST VOORTREKKER (B) (I)PROCEED TO LADYSMITH AND RETURN. (II)PROCEED FR PROCEED TILL T ROAD, ALLEN S TERMINUS AND	ERT WESSEL DRIVE ON THE THIRD INTERSECTION T STEPHENSON STREET, PROCEED TILL INTERSECTIO INTERSECTION, THEN TURN RIGHT TO FARADAY STI Y AND TURN LEFT TO VAN DER BIJLROAD AND TUR REET ON SECOND INTERSECTION TURN RIGHT TO / ROAD AND PROCEED TILL NEWCASTLE TERMINUS. FROM MATHUKUSA INTERSECTION WITH (R34) NEW ROAD, ALLEN STREET AND TURN LEFT TOKIRKLANE OM MATHUKUSA INTERSECTION WITH (R34) NEWCA THE LEFT OFF-RAMP TO ALBERT WESSEL DRIVE AN TREET AND TURN LEFT TO EITHER MURCHISON OR RETURN.	URN RIGHT TO I NAND TURN LE REET AND TURN TURN N RIGHT TO HAF ALLEN STREET / AND RETURN TO COASTLEROAD T D STREET TURN ASTLE ROAD TILL D PROCEED TO	HT TO NEWCASTLE INDUSTRIAL, PROCEED WITH ASIPHEPHE DIESEL STREET AND TURN RIGHT TO GUTENBERG ROAD AND FT TO MARCONI DRIVE, PROCEED AND TURN RIGHT TO ALBERT I RIGHT TO INDUSTRIA STREET, PROCEED TILL INTERSECTION ROWICK STREET TURN LEFT TO EITHER HARDING STREET OR NUD TURN LEFT TO KIRKLAND STREET AND TURN RIGHT TO O SIZWENI. ILL N11 (NATIONAL ROAD) TURN LEFT TO N11 THEN TURNRIGHT RIGHT TO VOORTREKKER ROAD AND TO NEWCASTLE TERMINUS L INTERSECTION TURN RIGHT TO N11 (NATIONAL ROAD) AND THE THIRD INTERSECTION AND TURN RIGHT TO LADYSMITH EET, TURN RIGHT TO VOORTREKKER ROAD TO NEWCASTLE
12.5	FROM SIZWE TA ALONG LADYSM ALONG KERK ST	IITH ROAD,LEFT INTO R23 RIGHT INTO UTRECHT RO IREET TO THE STATION TAXI RANK IN VRYHEID AND R AGREEMENT RESTRICTION : BETWEEN NEWCAST	AD RIGHT INTO RETURN OVER	URCHISON STREET RIGHT INTO ALLEN STREET CONTINUE R34 LEFT AT BLOOD RIVER TO R34 INTO VRYHEID CONTINUE THE SAME ROUTE.TIME TABLE : AS AND WHEN REQUIRED D NO PERSONS WILL BEPICKED UP AND ALSO BETWEEN VRYHEID

	1		
		transport	GAZETTE
Q.		Department:	LGKZNG49-2023-MAR
		Transport <b>Province of KwaZulu-Natal</b>	REGION: ALL
12.6			
	MOVE BETWEEL CROSS MBABAN	N MAFAHLAWANE AND (42) OR INVERNESS / NE RIVER NEAR SPOOKMILL FARM AND PRO	ERWATER AREA TILL YOU CROSS THE BRIDGE OF NTENDEKA RIVER. CONTINUE AND AREA. PROCEED TILL SKRAAM AREA NEAR RAMLAN STORE AND PROCEED TILL YOU CEED TILL SPRINGBOKLAAGTE, PROCEED TILL BLACKBANK PRIMARY SCHOOL, 400L, PROCEED TILL ANNIEVALE AREA TILL MDAKANE TERMINUS AND BACK TO
12.7	2100F52207J510	189161 - NEWCASTLE TO VRYHEID	
	ALONG LADYSM ALONG KERK S TIME TABLE : AS TARIFF : AS PEF	IITH ROAD, LEFT INTO R23 RIGHT INTO UTR TREET TO THE STATION TAXI RANK IN VRYH § AND WHEN REQUIRED § AGREEMENT	
10.0		BETWEEN NEWCASTLE AND VRYHEID NO P 0189156 - NEWCASTLE TO BENONI	ERSONS WILL BE PICKED UP AND ALSO BETWEEN VRYHEID AND NEWCASTLE.
12.8		E NEWCASTLE TO BENONI	
			TURN LEFT TO VOORTREKKER STREET AND TURN LEFT TO KIRKLAND STREET AND TURN
	LEFT TO ALLEN VOLKRUST). FR AND TURN RIGH PROCEED TILL IN HEIDELBERG ERMELO ROAD. TURN RIGHT TO RS1 TO BENONI TO HARPUR EVI RIGHT TO LIVEF LEFT TO COMM HEIDELBERG, R	STREET. PROCEED TILL OFF-RAMP AND TU OM N11 PROCEED TILL LANGSNEK STREET, IT TO R23 TO STANDERTON (NO PICKING UF ANDEL STREET AND PROCEED TILL LOMB, ), R42 PAST NIGEL, R51 TO SPRINGS, PROC PROCEED TILL SECOND AVENUE TURN RIG FIRST STREET AND TURN RIGHT TO SECO AND TURN RIGHT TO PAUL KRUGER AND T E STREET AND TURN RIGHT TO BENONI STA POOL ROAD AND TURNLEFT TO LANCASTE SSIONER STREET AND TURN LEFT TO VAN ETURN VIA SAME ROADS AS FORWARD JOU	RN LEFT TO N11 (NATIONAL ROAD) TO VOLKSRUST (NO PICKING UP OR DROPPING OFF IN VOLKSRUST. PROCEED TILL JOUBERT STREET AND TURN LEFT TO DAN PIENAAR STREET OR DROPPING OFF IN STANDERTON). PROCEED TILL BOTHA STREET, STANDERTON. ARD STREET AND TURN LEFT TO R23 TO HEIDELBERG (NO PICKING UP OR DROPPING OFF ED AND TURN LEFT TO N17 AND TURN LEFT TO R29 TO SPRINGS AND TURN LEFT TO HIT TO SPRINGS TAXI RANK (DROP OFF ON FORWARD JOURNEY ONLY). FROM THERE ND STREET AND TURN LEFT TO FOURTH AVENUE AND PROCEED TILL R29. PROCEED TILL JRN LEFT TO MAIN REFF ROAD AND TURN LEFT TO WILSTEARD AVENUE AND TURN LEFT TION TAXI RANK. FROM BENONI STATION TAXI RANK TURN TO LUTON ROAD AND TURN R ROAD, TURN RIGHT TO BIRMINGHAM ROAD TURN RIGHT TO LINCOLN STREET TURN DYK ROAD. TURN RIGHT TO BARRY MARAIS ROAD AND TURN RIGHT TO R23 TO JRN LEY HEIDELBERG, STANDERTON, VOLKSRUST.
12.9	2202BQ2100F50	0189159 - NEWCASTLE TO NEWCASTLE SUE	URBS (EMAKHISINI)
	AND TURN RIGH AQUA-MARINE S ROAD, PROCEE	IT TO DRAKENSBERG ROAD, PROCEED AND STREET AND TURN RIGHT TO AMETHYS STF	D TURN LEFT TO ALLEN STREET, PROCEED UNTIL DRAKENSBERG ROAD INTERSECTION TURN LEFT TO TUGELA DRIVE AND TURN RIGHT TO VON ECK STREET, TURN LEFT TO EET TURN RIGHT TO DRAKENSBERG ROAD, ON THE INTERSECTION TURN TO VICTORIA IND TURN RIGHT TO MURCHISON ON THE SECOND INTERSECTION TURN RIGHT TO INVUS.
		ASSENGERS ARE LOADED AND OFF-LOADE	D ANYWHERE AT THEIR REQUEST.
12.10	FROM TERMINU OFF-RAMP AND LANGSNEK STR STANDERTON (I AND PROCEED NIGEL, R51 TO S SECOND AVENU AND TURN RIGH RIGHT TO PAUL AND TURN RIGH AND TURN RIGH STREET AND TU	TURN LEFT TO N11 (NATIONAL ROAD) TO V EET, VOLKSRUST. PROCEED TILL JOUBERT NO PICKING UP OR DROPPING OFF IN STAN TILL LOMBARD STREET AND TURN LEFT TO SPRINGS, PROCEED AND TURN LEFT TO N1. IE TURN RIGHT TO SPRINGS TAXI RANK (DF IT TO SECOND STREET AND TURN LEFT TO KRUGER AND TURN LEFT TO MAIN REFF RI TO DENCONI STATION TAXI RANK. FROM B TO LANCASTER ROAD, TURN RIGHT TO BIF	ND TURN LEFT TO KIRKLAND STREET AND TURN LEFT TO ALLEN STREET. PROCEED TILL DLKSRUST (NO PICKING UP OR DROPPING OFF IN VOLKRUST). FROM N11 PROCEED TILL STREET AND TURN LEFT TO DAN PIENAAR STREET AND TURN RIGHT TO R23 TO DERTON). PROCEED TILL BOTHA STREET, STANDERTON. PROCEED TILL HANDEL STREET R23 TO HEIDELBERG (NO PICKING UP OR DROPPING OFF IN HEIDELBERG), R42 PAST 'AND TURN LEFT TO R29 TO SPRINGS AND TURN LEFT TO ERMELO ROAD. PROCEED TILL OP OFF ON FORWARD JOURNEY ONLY). FROM THERE TURN RIGHT TO FIRST STREET FOURTH AVENUE AND PROCEED TILL R29. PROCEED TILL R51 TO BENONI AND TURN DAD AND TURN LEFT TO WILSTEARD AVENUE AND TURN LEFT TO HARPUR EVE STREET ENONI STATION TAXI RANK TURN TO LUTON ROAD AND TURN RIGHT TO LIVERPOOL ROAD MINGHAM ROAD TURN RIGHT TO LINCOLN STREET TURN LEFT TO COMMISSIONER 'O BARRY MARAIS ROAD AND TURN RIGHT TO R23 TO HEIDELBERG, RETURN VIA SAME ATON, VOLKSRUST.
12.11	2202BS2100F50	0050319 - OSIZWENI TO NEWCASTLE	
	FROM SECTION	C OSIZWENI (BOB?S SHOPPING COMPLEX)	
	ROUTES		
	PROCEED TILL INTERSECTION (B) TURN RIGHT TO POLICE STA TURN RIGHT, PF (C) PROCEED TI EGAGASINI GEN	NTERSECTION AND TURN RIGHT TO FIVE S AND TURN RIGHT TO EMPOMPINI CENTRE 1 TO LONG HOMES AREA, PROCEED AND TU TION ROAD AND ON THE INTERSECTION TU ROCEED AND TURN LEFT TO EMPOMPINI, TI O SOIZWENI HIGH SCHOOL TURN LEFT AND	NTERSECTION TURN LEFT TO MSOMI, PROCEED AND TURN RIGHT TO MAKHANYA ROAD, TAR SHOPPING CENTRE, TURN LEFT TO XOLANI HIGH SCHOOL ROAD, PROCEED TILL HEN TURN LEFT TO (R34) NEWCASTLE ROAD. RN LEFT TO TOP RANK, PROCEED UNTIL VALLEY CAFÉ INTERSECTION AND TURN RIGHT RN LEFT TO WARD SIX, ZAMAZAMA, PROCEED TILL MAKHASANA INTERSECTION AND JRN LEFT TO (R34) NEWCASTLE ROAD. TURN RIGHT TO TOP RANK, PROCEED TILL VALLEY CAFÉ INTERSECTION, PROCEED TILL DEALER, MAKHASANA GENERAL DEALER, PROCEED AND TURN LEFT TO EMPOMPINI
	TO NEWCASTLE	<u>.</u>	
			) NEWCASTLE ROAD TILL N11 (NATIONAL ROAD) TURN TO LEFT TO N11 THEN TURN RIGHT IRKLAND STREET TURN RIGHT TO VOORTREKKER ROAD AND TO NEWCASTLE TERMINUS
	PROCEED TILL ROAD, ALLEN S TERMINUS AND	THE LEFT OFF-RAMP TO ALBERT WESSEL D	
12.12	2202BS2202BQ0	0151425 - OSIZWENI TO KWA MADAKANE TE	RMINUS.
	MAFAHLAWANE TO MOVE BETW	AND KWA MHLABA AREA AND PROCEED TI	VATER AREA TILL YOU CROSS NTENDEKA RIVER PROCEED TO MOVE BETWEEN LE SKAAN AREA VIA RAMLAAN STORE TILL YOU CROSS MBABANE RIVER AND PROCEED PROCEED TILL BLACKBANL SCHOOL AREA, FAIRBREEZE EMFUNDWENI AREA PROCEED ND RETURN TO OSIZWENI.



K		transport		GAZETTE
2		Department:		
2		Transport		LGKZNG49-2023-MAR REGION: ALL
	ANNU AND ANNE	Province of KwaZulu-Natal		REGION. ALL
1)	••	nber: APP0151872	2)	Gazette Number: LGKZNG49-2023-MAR
3)	Applicant: N.D I ID NO. 7510015	559082	4)	Applicant Address: P.O BOX 50424
	Association: OS	SIZWENI TAXI ASSOCIATION		OSIZWENI 2952
5)	Existing Licenc ID NO. NOT APP	e Holder: NOT APPLICABLE PLICABLE	6)	Existing Licence Holder Address: NOT APPLICABLE
7)	Type of applica	tion: NEW OPERATING LICENCE	8)	Operating Licence Number: NOTAVAILABLE
9)	Vehicle Type: N		10)	1 X 15 (SEATED) + 0 (STANDING)
11)	Region: AMAJU			
12.1				LAND STREET AND PROCEED TILL INTERSECTION AND TURN LEFT
	PROCEED TILL STREET IN STA KOC STREET AI R29 TO SPRING TO FIRST STRE BENONI AND TL HARPUREVA ST LIVERPOOL RO TO COMMISSIO R51 TO FRANKF TO R31 TOP VE	JOUBERT STREET AND TURN LEFT TO DAN PIENAAR STRI NDERTON, PROCEED TILL HANDER STREET AND PROCEE DT URN LEFT TO BOUMANN STREET AND TURN LEFT TO S AND TURN LEFT TO ERMELO ROAD, PROCEED TILL SEC ET AND TURN RIGHT TO SECOND STREET AND TURN LEF JRN RIGHT TO PAUL KRUGER AND TURN LEFT TO MAIN RI REET AND TURN RIGHT TO BENONI RANK NEAR THE STA AD AND TURN LEFT TO LANCHESTER ROAD, TURN RIGHT NER STREET, TURN LEFT VAN DYK, TURN RIGHT TO BARF ORD PROCEED AND TURN RIGHT TO N3 TO WARDEN. FR	eet and 1 d till loi r50 to le cond ave; t to fouf eef road tion froi to birmin ty marias om ward ion turn	M BENONI TURN RIGHT TO LITON ROAD AND TURN RIGHT TO VGHAM ROAD AND TURN RIGHT TOO LINCOLN STREET TURN LEFT IS ROAD AND TURN RIGHT TO R23 TO HEILDBERG PROCEED TILL EN TURN RIGHT TO R103 AND TURN RIGHT R103 AND TURN RIGHT RIGHT TO ALLEN STREET TURN RIGHT TO KIRKLAND ROAD AND
12.2	2100F52100F50	0047716 - OSIZWENI TO NEWCASTLE		
	1. FROM SECTION (A) TURN LEFT ROAD, PROCEEN TILLINTERSECT (B) TURN RIGHT POLICE STATIO RIGHT, PROCEED (C) PROCEED T EGAGASINI GEN	D TILL INTERSECTION AND TURN RIGHT FIVE STAR SHOP) ION AND TURN RIGHT TO EMPOMPINI CENTRE THEN TUR TO LONG HOMES AREA, PROCEED AND TURN LEFT TO T N ROAD AND ON THE INTERSECTION TURN LEFT TOWARI D AND TURN LEFT TO EMPOMPINI, TURN LEFT TO(R34)NE O OSIZWENI HIGH SCHOOL TURN LEFT AND TURN RIGHT	ITURN LEF PINGCENT NLEFT TO OPRANK,F O SIX, ZAM WCASTLE TOTOP RA	ROCEED UNTIL VALLEY CAFE INTERSECTION AND TURN RIGHTTO AZAMA, PROCEED TILL MAKHASANA INTERSECTION ANDTURN
				L N11 (NATIONAL ROAD)TURN TO LEFT TO N11 THEN TURNRIGHT
	TO LADYSMITH RETURN. (B) PROCEED F ANDPROCEED	ROAD, ALLEN STREET AND TURN LEFT TOKIRKLAND STR ROM MATHUKUSA INTERSECTION WITH (R34) NEWCASTLI FILL THE LEFT OFF-RAMP TO ALBERT WESSEL DRIVE AND	EET TURN EROAD TIL PROCEED	RIGHT TO VOORTREKKER AND TO TONEWCASTLE TERMINUS AND
	TERMINUS AND	RETURN ALONG THE RESERVE ROUTE TOOSIZWENI. O PICKING UP OR DROPPING OFF ON THE N34 AND N11.		
12.3	2100F52100F50	0047717 - NEWCASTLE SUBURBS (EMAKHISINI) TO NEWCA	STLE	
	POINT NEWCAS DRAKENSBERG TO VON ECK ST INTERSECTION	TLE TERMINUS FROM TERMINUS TURN LEFT TO VOORTR ROAD INTERSECTION AND TURN RIGHT TO DRAKENSBEI REET, TURN LEFT TO AQUA-MARINE STREET AND TURN F	EKKER RORD, RG ROAD, RIGHT TO A REET INTE	PROCEED AND TURN LEFT TO TUGELA DRIVE AND TURN RIGHT AMETHYS STREET TURN RIGHT TO DRAKENSBERG ROAD, ON THE RSECTION AND TURN RIGHT TO MURCHISON ON THE SECOND
12.4	2100F52100F50	0047719 - OSIZWENI TO NEWCASTLE		
	RÓAD TILL ALB TURN LEFT TO WESSEL DRIVE NEAR CEMETER MURCHISON ST VOORTREKKER (B) (I)PROCEED TO LADYSMITH AND RETURN. (II)PROCEED FF PROCEED TIL	ERT WESSEL DRIVE ON THE THIRD INTERSECTION TURN N STEPHENSON STREET, PROCEED TILL INTERSECTION AN INTERSECTION, THEN TURN RIGHT TO FARADAY STREET RY AND TURN LEFT TO VAN DER BIJLROAD AND TURN RIG REET ON SECOND INTERSECTION TURN RIGHT TO ALLEN ROAD AND PROCEED TILL NEWCASTLE TERMINUS AND F FROM MATHUKUSA INTERSECTION WITH (R34) NEWCAST ROAD, ALLEN STREET AND TURN LEFT TOKIRKLAND STR ROM MATHUKUSA INTERSECTION WITH (R34) NEWCASTLE THE LEFT OFF-RAMP TO ALBERT WESSEL DRIVE AND PRO THEET AND TURN LEFT TO EITHER MURCHISON OR KIRK	RIGHT TO D TURN LI AND TURN HT TO HA N STREET RETURN T LEROAD T EET TURN ROAD TIL DCEED TO	IHT TO NEWCASTLE INDUSTRIAL, PROCEED WITH ASIPHEPHE DIESEL STREET AND TURN RIGHT TO GUTENBERG ROAD AND EFT TO MARCONI DRIVE, PROCEED AND TURN RIGHT TO ALBERT N RIGHT TO INDUSTRIA STREET, PROCEED TILL INTERSECTION RDWICK STREET TURN LEFT TO EITHER HARDING STREET OR AND TURN LEFT TO KIRKLAND STREET AND TURN RIGHT TO O OSIZWENI. TILL N11 (NATIONAL ROAD) TURN LEFT TO N11 THEN TURNRIGHT RIGHT TO VOORTREKKER ROAD AND TO NEWCASTLE TERMINUS L INTERSECTION TURN RIGHT TO N11 (NATIONAL ROAD) AND THE THIRD INTERSECTION AND TURN RIGHT TO LADYSMITH EET, TURN RIGHT TO VOORTREKKER ROAD TO NEWCASTLE
12.5	FROM SIZWE TA ALONG LADYSM ALONG KERK S	IITH ROAD,LEFT INTO R23 RIGHT INTO UTRECHT ROAD RI TREET TO THE STATION TAXI RANK IN VRYHEID AND RET R AGREEMENT RESTRICTION : BETWEEN NEWCASTLE AN	GHT INTO JRN OVEF	AURCHISON STREET RIGHT INTO ALLEN STREET CONTINUE R34 LEFT AT BLOOD RIVER TO R34 INTO VRYHEID CONTINUE I THE SAME ROUTE.TIME TABLE : AS AND WHEN REQUIRED D NO PERSONS WILL BEPICKED UP AND ALSO BETWEEN VRYHEID

K.		transport	0 A 3 5 T 5
		transport Department:	GAZETTE
1		Transport	LGKZNG49-2023-MAR
	ASSESSME	Province of KwaZulu-Natal	REGION: ALL
12.6	2100F52100F600	0047718 - OSIZWENI TO KWAMDAKANE	
	MOVE BETWEEL CROSS MBABAN	N MAFAHLAWANE AND (42) OR INVERNE NE RIVER NEAR SPOOKMILL FARM AND	EKKERWATER AREA TILL YOU CROSS THE BRIDGE OF NTENDEKA RIVER. CONTINUE AND SS AREA. PROCEED TILL SKRAAM AREA NEAR RAMLAN STORE AND PROCEED TILL YOU PROCEED TILL SPRINGBOKLAAGTE, PROCEED TILL BLACKBANK PRIMARY SCHOOL, SCHOOL, PROCEED TILL ANNIEVALE AREA TILL MDAKANE TERMINUS AND BACK TO
12.7	2100F52207J510	189161 - NEWCASTLE TO VRYHEID	
	ALONG LADYSM ALONG KERK S TIME TABLE : AS TARIFF : AS PEF	IITH ROAD, LEFT INTO R23 RIGHT INTO ( TREET TO THE STATION TAXI RANK IN V § AND WHEN REQUIRED & AGREEMENT	EKKER STREET LEFT INTO MURCHISON STREET RIGHT INTO ALLEN STREET CONTINUE JTRECHT ROAD RIGHT INTO R34 LEFT AT BLOOD RIVER TO R34 INTO VRYHEID CONTINUE RYHEID AND RETURN OVER THE SAME ROUTE.
12.8		BETWEEN NEWCASTLE AND VRYHEID N 0189156 - NEWCASTLE TO BENONI	O PERSONS WILL BE PICKED UP AND ALSO BETWEEN VRYHEID AND NEWCASTLE.
		E NEWCASTLE TO BENONI AND BACK ST	ARTING POINT
	LEFT TO ALLEN VOLKRUST). FR AND TURN RIGH PROCEED TILL IN HEIDELBERG ERMELO ROAD. TURN RIGHT TO RS1 TO BENONI TO HARPUR EVI RIGHT TO LIVEF LEFT TO COMM HEIDELBERG, R	STREET. PROCEED TILL OFF-RAMP AND OM N11 PROCEED TILL LANGSNEK STRI IT TO R23 TO STANDERTON (NO PICKIN) HANDEL STREET AND PROCEED TILL LC ), R42 PAST NIGEL, R51 TO SPRINGS, PF PROCEED TILL SECOND AVENUE TURN FIRST STREET AND TURN RIGHT TO SE AND TURN RIGHT TO PAUL KRUGER AN E STREET AND TURN RIGHT TO BENONI PROOL ROAD AND TURNLEFT TO LANCA ISSIONER STREET AND TURN LEFT TO V ETURN VIA SAME ROADS AS FORWARD	NUS TURN LEFT TO VOORTREKKER STREET AND TURN LEFT TO KIRKLAND STREET AND TURN D TURN LEFT TO N11 (NATIONAL ROAD) TO VOLKSRUST (NO PICKING UP OR DROPPING OFF IN EET, VOLKSRUST. PROCEED TILL JOUBERT STREET AND TURN LEFT TO DAN PIENAAR STREET 3 UP OR DROPPING OFF IN STANDERTON). PROCEED TILL BOTHA STREET, STANDERTON. IMBARD STREET AND TURN LEFT TO R23 TO HEIDELBERG (NO PICKING UP OR DROPPING OFF ROCEED AND TURN LEFT TO N17 AND TURN LEFT TO R29 TO SPRINGS AND TURN LEFT TO RIGHT TO SPRINGS TAXI RANK (DROP OFF ON FORWARD JOURNEY ONLY). FROM THERE COND STREET AND TURN LEFT TO FORWARD JOURNEY ONLY). FROM THERE STATION TAXI RANK, FROM BENONI STATION TAXI RANK TURN TO LUTON ROAD AND TURN STER ROAD, TURN RIGHT TO BIRMINGHAM ROAD TURN RIGHT TO LINCOLN STREET TURN (AN DYK ROAD. TURN RIGHT TO BARRY MARAIS ROAD AND TURN RIGHT TO R23 TO JOURNEY VIA HEIDELBERG, STANDERTON, VOLKSRUST.
12.9		0189159 - NEWCASTLE TO NEWCASTLE	
	AND TURN RIGH AQUA-MARINE S ROAD, PROCEE	IT TO DRAKENSBERG ROAD, PROCEED STREET AND TURN RIGHT TO AMETHYS	AND TURN LEFT TO ALLEN STREET, PROCEED UNTIL DRAKENSBERG ROAD INTERSECTION AND TURN LEFT TO TUGELA DRIVE AND TURN RIGHT TO VON ECK STREET, TURN LEFT TO STREET TURN RIGHT TO DRAKENSBERG ROAD, ON THE INTERSECTION TURN TO VICTORIA ON AND TURN RIGHT TO MURCHISON ON THE SECOND INTERSECTION TURN RIGHT TO ERMINUS.
10.10		ASSENGERS ARE LOADED AND OFF-LO	ADED ANYWHERE AT THEIR REQUEST.
12.10	FROM TERMINU OFF-RAMP AND LANGSNEK STR STANDERTON (I AND PROCEED NIGEL, R51 TO S SECOND AVENU, AND TURN RIGH RIGHT TO PAUL AND TURN RIGH AND TURN RIGH STREET AND TU	TURN LEFT TO N11 (NATIONAL ROAD) T EET, VOLKSRUST. PROCEED TILL JOUB NO PICKING UP OR DROPPING OFF IN S TILL LOMBARD STREET AND TURN LEFT SPRINGS, PROCEED AND TURN LEFT TO JE TURN RIGHT TO SPRINGS TAXI RANK IT TO SECOND STREET AND TURN LEFT KRUGER AND TURN LEFT TO MAIN REE IT TO BENONI STATION TAXI RANK. FRO TO LANCASTER ROAD, TURN RIGHT TO	ET AND TURN LEFT TO KIRKLAND STREET AND TURN LEFT TO ALLEN STREET. PROCEED TILL O VOLKSRUST (NO PICKING UP OR DROPPING OFF IN VOLKRUST), FROM N11 PROCEED TILL ERT STREET AND TURN LEFT TO DAN PIENAAR STREET AND TURN RIGHT TO R23 TO TANDERTON). PROCEED TILL BOTHA STREET, STANDERTON. PROCEED TILL HANDEL STREET TO R23 TO HEIDELBERG (NO PICKING UP OR DROPPING OFF IN HEIDELBERG), R42 PAST N17 AND TURN LEFT TO R29 TO SPRINGS AND TURN LEFT TO ERMELO ROAD. PROCEED TILL (DROP OFF ON FORWARD JOURNEY ONLY). FROM THERE TURN RIGHT TO FIRST STREET TO FOURTH AVENUE AND PROCEED TILL R29. PROCEED TILL R51 TO BENONI AND TURN F ROAD AND TURN LEFT TO WILSTEARD AVENUE AND TURN LEFT TO HARPUR EVE STREET M BENONI STATION TAXI RANK TURN TO LUTON ROAD AND TURN RIGHT TO LIVERPOOL ROAD ) BIRMINGHAM ROAD TURN RIGHT TO LINCOLN STREET TURN LEFT TO COMMISSIONER HT TO BARRY MARAIS ROAD AND TURN RIGHT TO R23 TO HEIDELBERG, RETURN VIA SAME JDEPTON, VOLKSRUST.
12.11	2202BS2100F50	0050319 - OSIZWENI TO NEWCASTLE	
		C OSIZWENI (BOB?S SHOPPING COMPL	EX).
	PROCEED TILL INTERSECTION (B) TURN RIGHT TO POLICE STA TURN RIGHT, PF (C) PROCEED TO EGAGASINI GEN	INTERSECTION AND TURN RIGHT TO FIV AND TURN RIGHT TO EMPOMPINI CENT TO LONG HOMES AREA, PROCEED AND TION ROAD AND ON THE INTERSECTION ROCEED AND TURN LEFT TO EMPOMPIN O OSIZWENI HIGH SCHOOL TURN LEFT	HE INTERSECTION TURN LEFT TO MSOMI, PROCEED AND TURN RIGHT TO MAKHANYA ROAD, (E STAR SHOPPING CENTRE, TURN LEFT TO XOLANI HIGH SCHOOL ROAD, PROCEED TILL RE THEN TURN LEFT TO (R34) NEWCASTLE ROAD. 0 TURN LEFT TO TOP RANK, PROCEED UNTIL VALLEY CAFÉ INTERSECTION AND TURN RIGHT I TURN LEFT TO WARD SIX, ZAMAZAMA, PROCEED TILL MAKHASANA INTERSECTION AND I, TURN LEFT TO (R34) NEWCASTLE ROAD. AND TURN RIGHT TO TOP RANK, PROCEED TILL VALLEY CAFÉ INTERSECTION, PROCEED TILL RAL DEALER, MAKHASANA GENERAL DEALER, PROCEED AND TURN LEFT TO EMPOMPINI
	TO NEWCASTLE	E.	
			R34) NEWCASTLE ROAD TILL N11 (NATIONAL ROAD) TURN TO LEFT TO N11 THEN TURN RIGHT TO KIRKLAND STREET TURN RIGHT TO VOORTREKKER ROAD AND TO NEWCASTLE TERMINUS
	B) PROCEED FF PROCEED TILL ROAD, ALLEN S TERMINUS AND CONDITIONS: N	THE LEFT OFF-RAMP TO ALBERT WESS TREET AND TURN LEFT TO EITHER MUR RETURN ALONG THE REVERSE ROUTE O PICKING UP OR DROPPING OFF ON TH	IE R34 AND N11
12.12	2202BS2202BQ0	0151425 - OSIZWENI TO KWA MADAKAN	E TERMINUS.
	MAFAHLAWANE TO MOVE BETW	AND KWA MHLABA AREA AND PROCEE	ERWATER AREA TILL YOU CROSS NTENDEKA RIVER PROCEED TO MOVE BETWEEN D TILL SKAAN AREA VIA RAMLAAN STORE TILL YOU CROSS MBABANE RIVER AND PROCEED TE PROCEED TILL BLACKBANL SCHOOL AREA, FAIRBREEZE EMFUNDWENI AREA PROCEED IS AND RETURN TO OSIZWENI.

		transport Department: Transport Province of KwaZulu-Nat	AI ACTION: ALL
12.13	FROM SECTION MSOMI PROCEE HIGH SCHOOL, F STRAIGHT TO SI PROCEED TILL I INTERSECTION / AND TURN LEFT SHOPPING COM AREA AND PRO MAGISTRATE R (B). ON MADADE INTERSECTION / INTERSECTION / INTERSECTION / PROCEED VIA M INTERSECTION /	D AND TURN RIGHT TO KWA ? MAKI PROCEED TILL INTERSECTIO AND PROCEED TILL INTERSECTIO AND PR AND TURN LEFT TO SECTION 6 BOU TO AMAZULU HIGH SCHOOL ROAD PLEX ON THE INTERSECTION TURN CEED TILL CLINIC INTERSECTION TURN ADD AND PROCEED TILL MAGISTRA' NI I9NDUSTRIAL AREA INTERSECTION AND TURN LEFT TO MADADENI HO AND TURN LEFT TO CHECKERS RO/ ION AND TURN LEFT TO MAGISTRA' ITERSECTION TURN RIGHT TO BLA/ TURN LEFT TO SECTION 7 ROAD PR ADDDA SHOPPING COMPLEX AND T UNN RIGHT AND PROCEED AND TURN IDN A ROAD PROCEED AND TURN ADD AND A ROAD PROCEED AND TURN IDN A AND 3 ROAD PROCEED TILL II	MPLEX) TURN LEFT TO KHUZANI SHOPPING COMPLEX ON THE INTERSECTIONB TURN LEFT TO IANYA ROAD PROCEED AND TURN RIGHT TO FIVES STAR SHOPPING CENTRE TURN LEFT XOLANI JRN RIGHT TO EMPOMPINI CENTRE THEN TURN LEFT TO R34 ROAD TO NEWCASTLE PROCEED PROCEED TILL ON THE INTERSECTION TURN RIGHT TO MADADENI INDUSTERIAL AREA ROAD DCEED BETWEEN SECTION 6 AND INDUSTRIAL AREA PROCEED TILL SECTION 6 AND SECTION 7 NDARY ROAD BETWEEN SECTION 0 SAND SECTION 7 PROCEED VIA MADODA SHOPPING COMPLEX AND ON THE INTERSECTION TURN RIGHT AND PROCEED VIA MADODA SHOPPING COMPLEX AND ON THE INTERSECTION TURN RIGHT AND PROCEED TILL MADADENI HOSPITAL AND ZENZELE RIGHT AND PROCEED TILL INTERSECTION TURN LEFT TO MADADENI SHOPPING CHECKERS ID TURN LEFT BETWEEN SECTION 2 AND 3 ROAD TILL INTERSECTION AND TURN LEFT TO TE AREA AND RETURN TO OSIZWENI IN TURN LEFT TO MADADENI BOUNDARY ROAD AND PROCEED TILL MADADENI HOSPITAL SPITAL AND PROCEED TILL ZENZELE COMPLEX INTERSECTION AND PROCEED TILL D AND PROCEED TILL CLINIC INTERSECTION AND TURN LEFT BETWEEN SECTION 2 AND 3 ROAD TE AREA AND RETURN TO OSIZWENI IN WBOSCH AREA AND ROED BETWEEN BLAAWBOSCH AND SECTION 7 ROAD ON THE OCEED TILL SCHOLE DETWEEN BLAAWBOSCH AND SECTION 7 ROAD ON THE OCEED TILL SCHOLE DETWEEN BLAAWBOSCH AND SECTION TORAD ON THE ID CEED TILL SCHOLE DADADAD ROAD AND ON INTERSECTION TORN RIGHT TILL RN LEFT TO CHECKERS ROAD AND PROCEED TILL CLINIC INTERSECTION AND TURN RIGHT TILL RN LEFT TO CHECKERS ROAD AND PROCEED TILL CLINIC INTERSECTION AND TURN RIGHT TILL RN LEFT TO CHECKERS ROAD AND PROCEED TILL CLINIC INTERSECTION AND TURN LEFT ITERSECTION AND TURN LEFT TO MAGISTRATE AREA AND
12.14	FROM OSIZWEN	AND TUN TO TOP RANK AND PROCE	A. SHOPRITE STORE) TURN LEFT TO POLICE STATION AND PROCEED TILL VALLEY CAFÉ ED AND TURN RIGHT AND MOVE BETWEEN LONGHOMES TO OSIZWENI HIGH SCHOOL PROCEED PPING COMPLEX PROCEED AND TURN RIGHT TO FULATHELA AREA PROCEED VIA INVERNESS A VIA KWA 2 MHLABA ROAD AND PROCEED TILL KWA 2 MHLABA AREA AND RETURN TO OSIZWENI.

		transport		CAZETTE
2		transport Department:		GAZETTE LGKZNG49-2023-MAR
2		Transport Province of KwaZulu-Natal		REGION: ALL
1)	Application Nur	nber: APP0151873	2)	Gazette Number: LGKZNG49-2023-MAR
3)	Applicant: L ZW ID NO. 70060664	ANE	4)	Applicant Address: P.O BOX 50130 OSIZWENI KWAZULU-NATAL
5)	Existing Licence ID NO. NOT APP	e Holder: NOT APPLICABLE PLICABLE	6)	2952 Existing Licence Holder Address: NOT APPLICABLE
7)	Type of applicat	tion: NEW OPERATING LICENCE	8)	Operating Licence Number: NOTAVAILABLE
9)	Vehicle Type: M		10)	1 X 15 (SEATED) + 0 (STANDING)
11)	Region: AMAJU			
12.1	2100F51205LC10	0151428 - NEWCASTLE TO BENONI		
	TO ALLEN STRE PROCEED TILL STREET IN STAIL KOC STREET AN R29 TO SPRING TO FIRST STREI BENONI AND TL HARPUREVA ST LIVERPOOL RO. TO COMMISSIOI R51 TO FRANKE TO R31 TOP VEI	ET, PROCEED TILL OFF- RAMP TO VOLKSRUST AN JOUBERT STREET AND TURN LEFT TO DAN PIENA NDERTON, PROCEED TILL HANDER STREET AND T ND TURN LEFT TO BOUMANN STREET AND TURN L S AND TURN LEFT TO ERMELO ROAD, PROCEED T ET AND TURN RIGHT TO SECOND STREET AND TU I'RN RIGHT TO PAUL KRUGER AND TURN LEFT TO REET AND TURN RIGHT TO BENONI RANK NEAR T AD AND TURN LEFT TO LANCHESTER ROAD, TURN NER STREET, TURN LEFT VAN DYK, TURN RIGHT ORD PROCEED AND TURN HIGHT TO NS TO WART	ND JOIN N11 NATIC AR STREET AND T PROCEED TILL LON LEFT TO R50 TO LE TILL SECOND AVEN MAIN REEF TO FOUF MAIN REEF ROAD (THE STATION FROI N RIGHT TO BIRMIN TO BARRY MARIAS DEN. FROM WARDI ERSECTION TURN	AND STREET AND PROCEED TILL INTERSECTION AND TURN LEFT INAL ROAD PROCEED TILL LANGSNEK STREET IN VOLKSRUST, URN RIGHT TO R23 TO STANDERTON PROCEED TILL BOTHA MEARD STREET AND TURN LEFT TO R23 TO HEILDBERG TURN TO ANDRA. PROCEED AND TURN LEFT TO N17 AND TURN LEFT TO NUE AND TURN RIGHT TO TAXI ? RANK FROM THERE TURN RIGHT ATH AVENUE. PROCEED TILL R29 AND PROCEED TILL R51 TO AND TURN LFT TO WILSTAERD AVENUE TURN LIGHT TO GHAM ROAD AND TURN RIGHT TO LITON ROAD AND TURN RIGHT TO IGHAM ROAD AND TURN RIGHT TO R23 TO HEILDBERG PROCEED TILL EN TURN RIGHT TO R23 TO HEILDBERG PROCEED TILL EN TURN RIGHT TO R23 TO HEILDBERG PROCEED TILL RIGHT TO ALLEN STREET TURN RIGHT TO KIRKLAND ROAD AND JUS.
12.2	2100F52100F500	0047716 - OSIZWENI TO NEWCASTLE		
	1. FROM SECTIC (A) TURN LEFT ROAD, PROCEET TILLINTERSECT (B) TURN RIGHT POLICE STATIO RIGHT, PROCEE (C) PROCEED T EGAGASINI GEN AND TURN LEFT	D TILL INTERSECTION AND TURN RIGHT FIVE STAI ION AND TURN RIGHT TO EMPOMPINI CENTRE TH TO LONG HOMES AREA, PROCEED AND TURN LEF N ROAD AND ON THE INTERSECTION TURN LEFT D AND TURN LEFT TO EMPOMPINI, TURN LEFT TO O OSIZWENI HIGH SCHOOL TURN LEFT AND TURN LERAL DEALER, PHUMLA MQASHI GENERAL DEALI TO (R34)NEWCASTLE ROAD.	SECTIONTURN LEF R SHOPPINGCENT IEN TURNLEFT TO FT TO TOPRANK,F TOWARD SIX, ZAM ((R34)NEWCASTLE I RIGHT TOTOP RA	PROCEED UNTIL VALLEY CAFE INTERSECTION AND TURN RIGHTTO AZAMA, PROCEED TILL MAKHASANA INTERSECTION ANDTURN
	TO NEWCASTLE	ROM MATHUKUSA INTERSECTION WITH (R34) NEV	VCASTLEROAD TIL	L N11 (NATIONAL ROAD)TURN TO LEFT TO N11 THEN TURNRIGHT
	RETURN. (B) PROCEED FI ANDPROCEED T ROAD,ALLEN ST TERMINUS AND	ROM MATHUKUSA INTERSECTION WITH (R34) NEV FILL THE LEFT OFF-RAMP TO ALBERT WESSEL DR	VCASTLEROAD TIL IVE ANDPROCEED R KIRKLAND STREI 'ENI.	RIGHT TO VOORTREKKER AND TO TONEWCASTLE TERMINUS AND L INTERSECTION TURN RIGHT TO N11 (NATIONAL ROAD) TO THE THIRD INTERSECTION AND TURN RIGHT TOLADYSMITH ET TURN RIGHT TO VOORTREKKER ROADTO NEWCASTLE
12.3	2100F52100F500	0047717 - NEWCASTLE SUBURBS (EMAKHISINI) TO	NEWCASTLE	
	POINT NEWCAS DRAKENSBERG TO VON ECK ST INTERSECTION	TLE TERMINUS FROM TERMINUS TURN LEFT TO ROAD INTERSECTION AND TURN RIGHT TO DRAM REET, TURN LEFT TO AQUA-MARINE STREET AND	VOORTREKKER RC KENSBERG ROAD, D TURN RIGHT TO V VICK STREET INTE	DED AND OFF-LOADED ANYWHERE AT THEIR REQUEST.STARTING IAD AND TURN LEFT TO ALLEN STREET, PROCEED UNTIL PROCEED AND TURN LEFT TO TUGELA DRIVE AND TURN RIGHT IMETHYS STREET TURN RIGHT TO DRAKENSBERG ROAD, ON THE RSECTION AND TURN RIGHT TO MURCHISON ON THE SECOND LE TERMINUS.
12.4	2100F52100F500	0047719 - OSIZWENI TO NEWCASTLE		
	RÓAD TILL ALBÉ TURN LEFT TO S WESSEL DRIVE NEAR CEMETEF MURCHISON ST VOORTREKKER (B) (I)PROCEED TO LADYSMITH AND RETURN. (II)PROCEED FR PROCEED TILL S ROAD, ALLEN S TERMINUS AND	ERT WESSEL DRIVE ON THE THIRD INTERSECTION STEPHENSON STREET, PROCEED TILL INTERSEC' INTERSECTION, THEN TURN RIGHT TO FARADAY 3 3Y AND TURN LEFT TO VAN DER BIJLROAD AND TI REET ON SECOND INTERSECTION TURN RIGHT T ROAD AND PROCEED TILL NEWCASTLE TERMINL FROM MATHUKUSA INTERSECTION WITH (R34) NI ROAD, ALLEN STREET AND TURN LEFT TOKIRKLA IOM MATHUKUSA INTERSECTION WITH (R34) NEW THE LEFT OFF-RAMP TO ALBERT WESSEL DRIVE / TREET AND TURN LEFT TO EITHER MURCHISON C RETURN.	N TURN RIGHT TO TION AND TURN LE STREET AND TURN URN RIGHT TO HAI O ALLEN STREET. JS AND RETURN TO EWCASTLEROAD T IND STREET TURN 'CASTLE ROAD TIL AND PROCEED TO	HT TO NEWCASTLE INDUSTRIAL, PROCEED WITH ASIPHEPHE DIESEL STREET AND TURN RIGHT TO GUTENBERG ROAD AND EFT TO MARCONI DRIVE, PROCEED AND TURN RIGHT TO ALBERT I RIGHT TO INDUSTRIA STREET, PROCEED TILL INTERSECTION ROWICK STREET TURN LEFT TO EITHER HARDING STREET OR AND TURN LEFT TO KIRKLAND STREET AND TURN RIGHT TO OSIZWENI. TILL N11 (NATIONAL ROAD) TURN LEFT TO N11 THEN TURNRIGHT RIGHT TO VOORTREKKER ROAD AND TO NEWCASTLE TERMINUS L INTERSECTION TURN RIGHT TO N11 (NATIONAL ROAD) AND THE THIRD INTERSECTION AND TURN RIGHT TO LADYSMITH EET, TURN RIGHT TO VOORTREKKER ROAD TO NEWCASTLE
12.5	FROM SIZWE TA ALONG LADYSM ALONG KERK S	IITH ROAD,LEFT INTO R23 RIGHT INTO UTRECHT F TREET TO THE STATION TAXI RANK IN VRYHEID A R AGREEMENT RESTRICTION : BETWEEN NEWCA3	ROAD RIGHT INTO ND RETURN OVER	IURCHISON STREET RIGHT INTO ALLEN STREET CONTINUE R34 LEFT AT BLOOD RIVER TO R34 INTO VRYHEID CONTINUE THE SAME ROUTE.TIME TABLE : AS AND WHEN REQUIRED D NO PERSONS WILL BEPICKED UP AND ALSO BETWEEN VRYHEID

		<b>transport</b> Department: Transport	GAZETTE LGKZNG49-2023-MAR REGION: ALL
	Staff.	Province of KwaZulu-Natal	nedion. All
12.6	FROM TOP RAN MOVE BETWEEI CROSS MBABAN	N MAFAHLAWANE AND (42) OR INVERNE NE RIVER NEAR SPOOKMILL FARM AND I	KKERWATER AREA TILL YOU CROSS THE BRIDGE OF NTENDEKA RIVER. CONTINUE AND SS AREA. PROCEED TILL SKRAAM AREA NEAR RAMLAN STORE AND PROCEED TILL YOU PROCEED TILL SPRINGBOKLAAGTE, PROCEED TILL BLACKBANK PRIMARY SCHOOL, SCHOOL, PROCEED TILL ANNIEVALE AREA TILL MDAKANE TERMINUS AND BACK TO
12.7	2100F52207J510	189161 - NEWCASTLE TO VRYHEID	
	ALONG LADYSM ALONG KERK ST TIME TABLE : AS TARIFF : AS PEF	IITH ROAD, LEFT INTO R23 RIGHT INTO U TREET TO THE STATION TAXI RANK IN V 3 AND WHEN REQUIRED 3 AGREEMENT	KKER STREET LEFT INTO MURCHISON STREET RIGHT INTO ALLEN STREET CONTINUE TRECHT ROAD RIGHT INTO R34 LEFT AT BLOOD RIVER TO R34 INTO VRYHEID CONTINUE RYHEID AND RETURN OVER THE SAME ROUTE.
12.8		0189156 - NEWCASTLE TO BENONI	
	LONG DISTANCI	E NEWCASTLE TO BENONI AND BACK ST	ARTING POINT
	LEFT TO ALLEN VOLKRUST). FR AND TURN RIGH PROCEED TILL I IN HEIDELBERG ERMELO ROAD. TURN RIGHT TO R51 TO BENONI TO HARPUR EVI RIGHT TO LIVEF LEFT TO COMMI HEIDELBERG, R	STREET. PROCEED TILL OFF-RAMP AND OM N11 PROCEED TILL LANGSNEK STRE IT TO R23 TO STANDERTON (NO PICKINA HANDEL STREET AND PROCEED TILL LC ), R42 PAST NIGEL, R51 TO SPRINGS, PF PROCEED TILL SECOND AVENUE TURN FIRST STREET AND TURN RIGHT TO SE AND TURN RIGHT TO PAUL KRUGER AN E STREET AND TURN RIGHT TO BENONI SSIONER STREET AND TURN LEFT TO V ETURN VIA SAME ROADS AS FORWARD	NUS TURN LEFT TO VOORTREKKER STREET AND TURN LEFT TO KIRKLAND STREET AND TURN TURN LEFT TO N11 (NATIONAL ROAD) TO VOLKSRUST (NO PICKING UP OR DROPPING OFF IN ET, VOLKSRUST. PROCEED TILL JOUBERT STREET AND TURN LEFT TO DAN PIENAAR STREET & UP OR DROPPING OFF IN STANDERTON). PROCEED TILL BOTHA STREET, STANDERTON. MBARD STREET AND TURN LEFT TO R23 TO HEIDELBERG (NO PICKING UP OR DROPPING OFF OCEED AND TURN LEFT TO N17 AND TURN LEFT TO R29 TO SPRINGS AND TURN LEFT TO RIGHT TO SPRINGS TAXI RANK (DROP OFF ON FORWARD JOURNEY ONLY). FROM THERE COND STREET AND TURN LEFT TO FOURTH AVENUE AND PROCEED TILL R29. PROCEED TILL D TURN LEFT TO MAIN REEF ROAD AND TURN LEFT TO WILSTEARD AVENUE AND TURN LEFT STATION TAXI RANK. FROM BENONI STATION TAXI RANK TURN TO LUTON ROAD AND TURN STER ROAD, TURN RIGHT TO BIRMINGHAM ROAD TURN RIGHT TO LINCOLN STREET TURN AN DYK ROAD. TURN RIGHT TO BARRY MARAIS ROAD AND TURN RIGHT TO R23 TO JOURNEY VIA HEIDELBERG, STANDERTON, VOLKSRUST.
12.9	2202BQ2100F50	0189159 - NEWCASTLE TO NEWCASTLE	SUBURBS (EMAKHISINI)
	AND TURN RIGH AQUA-MARINE S ROAD, PROCEE	IT TO DRAKENSBERG ROAD, PROCEED STREET AND TURN RIGHT TO AMETHYS	AND TURN LEFT TO ALLEN STREET, PROCEED UNTIL DRAKENSBERG ROAD INTERSECTION NND TURN LEFT TO TUGELA DRIVE AND TURN RIGHT TO VON ECK STREET, TURN LEFT TO STREET TURN RIGHT TO DRAKENSBERG ROAD, ON THE INTERSECTION TURN TO VICTORIA IN AND TURN RIGHT TO MURCHISON ON THE SECOND INTERSECTION TURN RIGHT TO FRMINUS.
		ASSENGERS ARE LOADED AND OFF-LO	ADED ANYWHERE AT THEIR REQUEST.
12.10	FROM TERMINU OFF-RAMP AND LANGSNEK STR STANDERTON (I AND PROCEED NIGEL, R51 TO S SECOND AVENU, AND TURN RIGH RIGHT TO PAUL AND TURN RIGH AND TURN RIGH STREET AND TU	TURN LEFT TO N11 (NATIONAL ROAD) T EET, VOLKSRUST. PROCEED TILL JOUBI NO PICKING UP OR DROPPING OFF IN S' TILL LOMBARD STREET AND TURN LEFT PRINGS, PROCEED AND TURN LEFT TO JE TURN RIGHT TO SPRINGS TAXI RANK IT TO SECOND STREET AND TURN LEFT KRUGER AND TURN LEFT TO MAIN REE IT TO BENONI STATION TAXI RANK. FRO TO LANCASTER ROAD, TURN RIGHT TO	T AND TURN LEFT TO KIRKLAND STREET AND TURN LEFT TO ALLEN STREET. PROCEED TILL O VOLKSRUST (NO PICKING UP OR DROPPING OFF IN VOLKRUST). FROM N11 PROCEED TILL CANDERTON). PROCEED TILL BOTHA STREET, STAND TURN NIGHT TO R23 TO ANDERTON). PROCEED TILL BOTHA STREET, STANDERTON. PROCEED TILL HANDEL STREET TO R23 TO HEIDELBERG (NO PICKING UP OR DROPPING OFF IN HEIDELBERG), R42 PAST N17 AND TURN LEFT TO R29 TO SPRINGS AND TURN LEFT TO ERMELO ROAD. PROCEED TILL (DROP OFF ON FORWARD JOURNEY ONLY). FROM THERE TURN RIGHT TO FIRST STREET TO FOURTH AVENUE AND PROCEED TILL R29. PROCEED TILL R51 TO BENONI AND TURN F ROAD AND TURN LEFT TO WILSTEARD AVENUE AND TURN LEFT TO CHARPNE EVE STREET M BENONI STATION TAXI RANK TURN TO LUTON ROAD AND TURN RIGHT TO LIVERPOOL ROAD BIRMINGHAM ROAD TURN RIGHT TO LINCOLN STREET TURN LEFT TO COMMISSIONER M TO BARRY MARAIS ROAD AND TURN RIGHT TO R23 TO HEIDELBERG, RETURN VIA SAME IDERTON, VOLKSRUST.
12.11	2202BS2100F500	0050319 - OSIZWENI TO NEWCASTLE	
		C OSIZWENI (BOB?S SHOPPING COMPL	EX).
	ROUTES		
	PROCEED TILL I INTERSECTION (B) TURN RIGHT TO POLICE STA TURN RIGHT, PP (C) PROCEED TO EGAGASINI GEN	NTERSECTION AND TURN RIGHT TO FIV AND TURN RIGHT TO EMPOMPINI CENTI TO LONG HOMES AREA, PROCEED AND TION ROAD AND ON THE INTERSECTION ROCEED AND TURN LEFT TO EMPOMPIN O OSIZWENI HIGH SCHOOL TURN LEFT A	IE INTERSECTION TURN LEFT TO MSOMI, PROCEED AND TURN RIGHT TO MAKHANYA ROAD, E STAR SHOPPING CENTRE, TURN LEFT TO XOLANI HIGH SCHOOL ROAD, PROCEED TILL RE THEN TURN LEFT TO (R34) NEWCASTLE ROAD. TURN LEFT TO TOP RANK, PROCEED UNTIL VALLEY CAFÉ INTERSECTION AND TURN RIGHT TURN LEFT TO WARD SIX, ZAMAZAMA, PROCEED TILL MAKHASANA INTERSECTION AND I, TURN LEFT TO (R34) NEWCASTLE ROAD. ND TURN RIGHT TO TOP RANK, PROCEED TILL VALLEY CAFÉ INTERSECTION, PROCEED TILL RAL DEALER, MAKHASANA GENERAL DEALER, PROCEED AND TURN LEFT TO EMPOMPINI
	TO NEWCASTLE		
	TO LADYSMITH AND RETURN. B) PROCEED FR PROCEED TILL ROAD, ALLEN S TERMINUS AND	ROAD, ALLEN STREET AND TURN LEFT <sup>3</sup> OM MATHUKUSA INTERSECTION WITH ( THE LEFT OFF-RAMP TO ALBERT WESSE	

		<b>transport</b> Department: Transport Province of KwaZulu-Natal		GAZETTE LGKZNG49-2023-MAR REGION: ALL
12.12	2202BS2202BQ0	151424 - OSIZWENI TO UTRECHT		
	NEWCASTLE TE	RMINUS TO SURBURBS (MAKHISHINI).		
	TO ALLEN STRE DRIVE AND TUR DRAKENSBURG MURCHISION RC (B). ON DRAKEN	ET PROCEED TILL DRAKENSBERG ROAD IN N RIGHT TO VON ECK STREET, TURN LEFT ROAD ON THE INTERSECTION TURN TO VIC AD ON THE SECOND INTERSECTION TURN SBERG INTERSECTION TURN RIGHT TO DR	TERSECTION AND LEFT TO DRAKENSBERG I TO AQUAMARINE STREET AND TURN RIGHT TORIA ROAD PROCEED TILL HARDWICK STF RIGHT TO VOORTREKKER STREET PROCEE	REET INTERSECTION A ND TURN RIGHT TO ED TILL NEWCASTLE TERMINUS AND RETURN. N BARRY HERTZOG PARK AND MAJUBA PARK
12.13	2202BS2202BQ0	)151425 - OSIZWENI TO KWA MADAKANE TE	RMINUS.	
	MAFAHLAWANE TO MOVE BETW	AND KWA MHLABA AREA AND PROCEED TI	PROCEED TILL BLACKBANL SCHOOL AREA, F	IVER PROCEED TO MOVE BETWEEN OU CROSS MBABANE RIVER AND PROCEED FAIRBREEZE EMFUNDWENI AREA PROCEED
12.14	2202BS2202BR0	151426 - OSIZWENI TO MADADENI.		
	MSOMI PROCEE HIGH SCHOOL, F STRAIGHT TO SI PROCEED TILL II INTERSECTION, AND TURN LEFT SHOPPING COM MAGISTRATE RC (B). ON MADADE INTERSECTION, INTERSECTION, INTERSECTION, PROCEED VIA M INTERSECTION	D AND TURN RIGHT TO KWA ? MAKHANYA PROCEED TILL INTERSECTIO AND TURN RIG VENTIEN, THEKU NINE MILES AND PROCE NDUSTRIAL AREA SECTION AND PROCEED ND TURN LEFT TO SECTION 6 BOUNDARY TO AMAZULU HIGH SCHOOL ROAD AND ON PLEX ON THE INTERSECTION TURN RIGHT ZED TILL CLINIC INTERSECTION AND TURN ADA AND PROCEED TILL MAGISTRATE ARE, NI ISNDUSTRIAL AREA INTERSECTION TURN ND TURN RIGHT TO MADADENI HOSPITAL NND TURN LEFT TO CHECKERS ROAD AND ION AND TURN LEFT TO MAGISTRATE ARE, TERSECTION TURN RIGHT TO BLAAWBOSG URN LEFT TO SECTION 7 ROAD PROCEED ADODA SHOPPING COMPLEX AND TURN LEF 'URN RIGHT AND PROCEED AND TURN LEF 'URN RIGHT AND PROCEED AND TURN LEF	IHT TO EMPOMPINI CENTRE THEN TURN LEF ED TILL ON THE INTERSECTION TURN RIGHT BETWEEN SECTION 6 AND INDUSTRIAL ARE. ROAD BETWEEN SECTION 6 AND SECTION 7 THE INTERSECTION TURN RIGHT AND PRO- CEED TILL INTERSECTION TURN LE I LEFT BETWEEN SECTION 2 AND 3 ROAD TIL AND RETURN TO OSIZWENI V LEFT TO MADADENI BOUNDARY ROAD AND AND PROCEED TILL ZENZELE COMPLEX INTI PROCEED TILL CLINIC INTERSECTION AND T AND RETURN TO OSIZWENI. I AND RETURN TO OSIZWENI. I AND RETURN TO OSIZWENI.	STAR SHOPPING CENTRE TURN LEFT XOLANI FT TO R34 ROAD TO NEWCASTLE PROCEED TO MADADENI INDUSTERIAL AREA ROAD A PROCEED TILL SECTION 6 AND SECTION 7 PROCEED VIA MADODA SHOPPING COMPLEX CEED TILL MADADENI HOSPITAL AND ZENZELE FFT TO MADADENI SHOPPING CHECKERS LL INTERSECTION AND TURN LEFT TO D PROCEED TILL MADADENI HOSPITAL ERSECTION AND PROCEED TILL TURN LEFT BETWEEN SECTION 2 AND 3 ROAD SCH AND SECTION 7 ROAD ON THE ON INTERSECTION 7 ROAD ON THE ON INTERSECTION TURN RIGHT TILL CLINIC INTERSECTION AND TURN LEFT
12.15	2202BS2202BS00	151427 - OSIZWENI TO KWA MHLABA.		
	INTERSECTION A	AND TUN TO TOP RANK AND PROCEED AND ON E AND D PROCEED VIA CJB SHOPPING	COMPLEX PROCEED AND TURN RIGHT TO F	N AND PROCEED TILL VALLEY CAFÉ OMES TO OSIZWENI HIGH SCHOOL PROCEED 'ULATHELA AREA PROCEED VIA INVERNESS A ? MHLABA AREA AND RETURN TO OSIZWENI.

2		<b>transport</b> Department: Transport Province of KwaZulu-Natal		GAZETTE LGKZNG49-2023-MAR REGION: ALL
1)	Application Nun	<b>1ber:</b> APP0151876	2)	Gazette Number: LGKZNG49-2023-MAR
3)	Applicant: JE M. ID NO. 49062402 Association: BE		4)	Applicant Address: P.O BOX 397 BERVILLE 3350
5)	Existing Licence ID NO. NOT APP	e Holder: NOT APPLICABLE LICABLE	6)	Existing Licence Holder Address: NOT APPLICABLE
7)	Type of applicat	ion: NEW OPERATING LICENCE	8)	Operating Licence Number: NOTAVAILABLE
9)	Vehicle Type: M	INIBUS	10)	1 X 15 (SEATED) + 0 (STANDING)
11)	Region: UTHUK	ELA		
12.1	FROM GREENPO	047624 - GREENPOINT - BERGVILLE DINT TAXI RANK, STRAIGHT WITH D282, TURI ET, TURN LEFT TO BERGVILLE TAXI RANK AN		LEFT TO KINGSWAY, TURN RIGHT TO TATHAM ROAD, TURN LEFT //E ROUTE.

×.		tranchart		0 A 7FTTF
2		transport Department:		GAZETTE
2		Transport		LGKZNG49-2023-MAR
	ANALISE SAME	Province of KwaZulu-Natal		REGION: ALL
1)	Application Nun	nber: APP0151877	2)	Gazette Number: LGKZNG49-2023-MAR
3)	Applicant: VM X ID NO. 42010302 Association: DU		4)	Applicant Address: F584 NTUZUMA T/SHIP P O KWAMASHU DURBAN KWA-ZULU NATAL 4360
5)	Existing Licence ID NO. NOT APP	e Holder: NOT APPLICABLE PLICABLE	6)	Existing Licence Holder Address: NOT APPLICABLE
7)	Type of applicat	tion: NEW OPERATING LICENCE	8)	Operating Licence Number: LGKZN1303000615
9)	Vehicle Type: M	INIBUS TAXI	10)	1 X 9-16 (SEATED) + 0 (STANDING)
11)	Region: DURBA	N CENTRAL		
12.1	2206LS22068T10	0051999 - DURBAN TO PIETERMARITZBURG		
	INBOUND			
	ALONG GREY S	TREET, TURN RIGHT INTO LEOPOLD STREET, INTO CANNO NG PIETERMARITZBURG, TURN LEFT INTO GREYTOWN ROA	NGATE R	AND FROM APPROVED TAXI RANK 38, GREY STREET, PROCEED OAD, RIGHT INTO N3, ALONG THE N3, AND ARRIVING AT OFF- EED UP UNTIL ARRIVING AT MARKET SQUARE ON CHURCH
	CONDITIONS			
	PASSENGERS T AREA.	O BE DROPPED OFF ONLY AT DESIGNATED MINIBUS TAXI	STOPPIN	G AREA AND NO PICKING UP OF PASSENGERS IN THE PINETOWN
	OUTBOUND			
	CROMPTON STR	REET, LEFT INTO M13, LEFT INTO N3, LEFT INTO BEREA RO	AD NORT	3, PROCEED ALONG N3, LEFT M13, LEFT OLD MAIN ROAD, RIGHT H, INTO OLD DUTCH ROAD, BECOMING ALICE STREET, INTO RANK .EFT INTO LORNE STREET, LEFT GREY STREET AND RANK.
12.2	2206LS2202C710	0052000 - DURBAN TO GREYTOWN.		
	INBOUND			
	FROM APPROVED TAXI RANK ON ALICE STREET RANK 22, TURN RIGHT INTO GREY STREET, AND FROM APPROVED TAXI RANK 38 ON GREY STREET PROCEED ALONG GREY STREET, TURN RIGHT INTO LEOPOLD STREET, INTO CANNONGATE ROAD, RIGHT INTO N3, PROCEED ALONG THE N3, AND ARRIVING AT OFF-RAMP INDICATING PIETERMARITZBURG, TURN RIGHT GREYTOWN ROAD, PROCEED ALONG GREYTOWN ROAD, INTO GREYTOWN AND RANK.			
	OUTBOUND			
	CROMPTON STR	WN RANK, PROCEED ALONG GREYTOWN ROAD, LEFT INTO REET, LEFT M13, LEFT N3, LEFT BEREA ROAD NORTH, INTO IG ALICE STREET, LEFT ALBERT STREET, LEFT LORNE STR	OLD DU	TCH ROAD, BECOMING ALICE STREET, INTO RANK 22, RANK 38,
12.3	21004R2206LS00	0052001 - DURBAN TO BULWER.		
	INBOUND			
	PROCEED ALON			STREET, AND FROM APPROVED TAXI RANK 38 ON GREY STREET ONGATE ROAD, RIGHT INTO N3, ALONG THE N3, FROM THE N3
	OUTBOUND			
	STREET, LEFT I	DRIVE ALONG TOWARDS THE N3, TURN RIGHT INTO N3, PF NTO M13, LEFT INTO N3, LEFT INTO BEREA ROAD NORTH, II IG ALICE STREET, LEFT INTO ALBERT STREET, LEFT INTO	NTO OLD	ALONG N3, AND TURN LEFT OLD MAIN ROAD, RIGHT CROMPTON DUTCH ROAD, BECOMING ALICE STREET, INTO RANK 22, RANK 38, TREET, LEFT INTO GREY STREET AND RANK.

		<b>transport</b> Department: Transport Province of KwaZulu-Natal		GAZETTE LGKZNG49-2023-MAR REGION: ALL
1)	Application Nun	nber: APP0151897	2)	Gazette Number: LGKZNG49-2023-MAR
3)	Applicant: NNB ID NO. 93081756 Association: BE		4)	Applicant Address: PO BOX 397 BERGVILLE 3350
5)	Existing Licence ID NO. NOT APP	e <b>Holder:</b> NOT APPLICABLE PLICABLE	6)	Existing Licence Holder Address: NOT APPLICABLE
7)	Type of applicat	ion: NEW OPERATING LICENCE	8)	Operating Licence Number: NOTAVAILABLE
9)	Vehicle Type: M	INIBUS	10)	1 X 15 (SEATED) + 0 (STANDING)
11)	Region: UTHUK	ELA		
12.1	FROM BETHANY	EFT TO P340, RIGHT TO KINGSWAY, RIGHT TO		D P341, TURN TO A1335, TURN INTO D443, RETURN TO P341, TURN TO WEST STREET, LEFT TO BERGVILLE TAXI RANK AND RETURN

		transport		GAZETTE
9		Department: Transport		LGKZNG49-2023-MAR
~	ALL	Province of KwaZulu-Natal		REGION: ALL
1)	Application Nur	nber: APP0151911	2)	Gazette Number: LGKZNG49-2023-MAR
3)	Applicant: SW M ID NO. 8411095 Association: OS		4)	Applicant Address: P.O BOX 50130 OSIZWENI 2952
5)	Existing Licenc ID NO. NOT APP	e Holder: NOT APPLICABLE PLICABLE	6)	Existing Licence Holder Address: NOT APPLICABLE
7)	Type of application	tion: NEW OPERATING LICENCE	8)	Operating Licence Number: NOTAVAILABLE
9)	Vehicle Type: M		10)	1 X 15 (SEATED) + 0 (STANDING)
11) 12.1	Region: AMAJU	BA 0151428 - NEWCASTLE TO BENONI		
12.1			EET TO KIBK	LAND STREET AND PROCEED TILL INTERSECTION AND TURN LEFT
	PROCEED TILL. STREET IN STAI KOC STREET AI R29 TO SPRING TO FIRST STRE BENONI AND TL HARPUREVA ST LIVERPOOL RO. TO COMMISSIO R51 TO FRANKF TO R31 TOP VEI	JOUBERT STREET AND TURN LEFT TO DAN PIENAAR S' NDERTON, PROCEED TILL HANDER STREET AND PROC ND TURN LEFT TO BOUMANN STREET AND TURN LEFT ' S AND TURN LEFT TO ERMELO ROAD, PROCEED TILL S ET AND TURN RIGHT TO SECOND STREET AND TURN L INR RIGHT TO PAUL KRUGER AND TURN LEFT TO MAIN REET AND TURN RIGHT TO BENONI RANK NEAR THE S AD AND TURN LEFT TO LANCHESTER ROAD, TURN RIGH NER STREET, TURN LEFT VAN DYK, TURN RIGHT TO BA NER STREET, TURN LEFT VAN DYK, TURN RIGHT TO BA	TREET AND T IEED TILL LOI TO R50 TO LE ECOND AVEI EFT TO FOUF REEF ROAD TATION FROI HT TO BIRMII RRY MARIAS FROM WARD CTION TURN	NAL ROAD PROCEED TILL LANGSNEK STREET IN VOLKSRUST, URN RIGHT TO R23 TO STANDERTON PROCEED TILL BOTHA MBARD STREET AND TURN LEFT TO R23 TO HEILDBERG TURN TO ANDRA. PROCEED AND TURN LEFT TO N17 AND TURN LEFT TO NUE AND TURN RIGHT TO TAXI ? RANK FROM THERE TURN RIGHT ATH AVENUE. PROCEED TILL R29 AND PROCEED TILL R51 TO AND TURN LFT TO WILSTAERD AVENUE TURN LEFT TO MENONI TURN RIGHT TO LITON ROAD AND TURN RIGHT TO GHAM ROAD AND TURN RIGHT TO LINCOLN STREET TURN LEFT ROAD AND TURN RIGHT TO R23 TO HEILDBERG PROCEED TILL EN TURN RIGHT TO R103 AND TURN RIGHT R103 AND TURN RIGHT RIGHT TO ALLEN STREET TURN RIGHT TO KIRKLAND ROAD AND TUS.
12.2	2100F52100F500	0047717 - NEWCASTLE SUBURBS (EMAKHISINI) TO NEW	CASTLE	
	NEWCASTLE SUBURBS (EMAKHISINI) ROUTES CONDITIONS: PASSENGERS ARE LOADED AND OFF-LOADED ANYWHERE AT THEIR REQUEST. STARTING POINT NEWCASTLE TERMINUS FROM TERMINUS TURN LEFT TO VOORTREKKER ROAD AND TURN LEFT TO ALLEN STREET, PROCEED UNTIL DRAKENSBERG ROAD INTERSECTION AND TURN RIGHT TO DRAKENSBERG ROAD, PROCEED AND TURN LEFT TO TUGELA DRIVE AND TURN RIGHT TO VON ECK STREET, TURN LEFT TO AQUA-MARINE STREET AND TURN RIGHT TO AMETHYS STREET TURN RIGHT TO DRAKENSBERG ROAD, ON THE INTERSECTION TURN TO VICTORIA ROAD, PROCEED TILL HARDWICK STREET INTERSECTION AND TURN RIGHT TO MURCHISON ON THE SECOND INTERSECTION TURN RIGHT TO VOORTREKKER STREET, PROCEED TILL NEWCASTLE TERMINUS.			
12.3	2100F52207J510	189161 - NEWCASTLE TO VRYHEID		
	ALONG LADYSM ALONG KERK S TIME TABLE : AS TARIFF : AS PER	1ITH ROAD, LEFT INTO R23 RIGHT INTO UTRECHT ROAE TREET TO THE STATION TAXI RANK IN VRYHEID AND RI S AND WHEN REQUIRED	D RIGHT INTC ETURN OVER	
12.4	2202BQ1100171	0189156 - NEWCASTLE TO BENONI		
	LONG DISTANC	E NEWCASTLE TO BENONI AND BACK STARTING POINT		
	STARTING POINT NEWCASTLE TERMINUS FROM TERMINUS TURN LEFT TO VOORTREKKER STREET AND TURN LEFT TO KIRKLAND STREET AND TURN LEFT TO ALLEN STREET. PROCEED TILL OFF-RAMP AND TURN LEFT TO NI1 (NATIONAL ROAD) TO VOLKSRUST (NO PICKING UP OR DROPPING OFF IN VOLKRUST), FROM N11 PROCEED TILL JOBERT STREET, VOLKSRUST. PROCEED TILL JOUBERT STREET AND TURN LEFT TO DAN PIENAAR STREE AND TURN RIGHT TO R23 TO STANDERTON (NO PICKING UP OR DROPPING OFF IN STANDERTON). PROCEED TILL JOUBERT STREET AND PROARS TREE AND TURN LEFT TO R23 TO STANDERTON (NO PICKING UP OR DROPPING OFF IN STANDERTON). PROCEED TILL BOTHA STREET, STANDERTON. PROCEED TILL HANDEL STREET AND PROCEED TILL LOMBARD STREET AND TURN LEFT TO R23 TO HEIDELBERG (NO PICKING UP OR DROPPING OFF IN STANDERTON). PROCEED TILL BOTHA STREET, STANDERTON. PROCEED TILL HANDEL STREET AND PROCEED TILL LOMBARD STREET AND TURN LEFT TO R23 TO HEIDELBERG (NO PICKING UP OR DROPPING OFF IN STANDERTON). PROCEED TILL STREET AND PROCEED TILL LOMBARD STREET AND TURN LEFT TO R23 TO HEIDELBERG (NO PICKING UP OR DROPPING OFF IN THE DELBERG), R42 PAST NIGEL, R51 TO SPRINGS, PROCEED AND TURN LEFT TO N17 AND TURN TEFT TO P3 TO SPRINGS AND TURN LEFT TO PAUL RATION AVENUE TURN RIGHT TO SPRINGS TAXI RANK (DROP OFF ON FORWARD JOURNEY ONLY). FROM THERE TURN RIGHT TO FIRST STREET AND TURN RIGHT TO SECOND STREET AND TURN LEFT TO FOURTH AVENUE AND PROCEED TILL R29. PROCEED TILL R51 TO BENONI AND TURN RIGHT TO SECOND STREET AND TURN LEFT TO FOURTH AVENUE AND PROCEED TILL R29. PROCEED TILL R51 TO BENONI AND TURN RIGHT TO BENONI STATION TAXI RANK. FROM BENONI STATION TAXI RANK TURN TO LUTON ROAD AND TURN LEFT TO HARPUR EVE STREET AND TURN RIGHT TO BENONI STATION TAXI RANK. FROM BENONI STATION TAXI RANK TURN TO LUTON ROAD AND TURN RIGHT TO LIVERPOOL ROAD AND TURN LEFT TO VAN DYK ROAD. TURN RIGHT TO BIRMINGHAM ROAD TURN RIGHT TO LINCOLN STREET TURN LEFT TO COMMISSIONER STREET AND TURN LEFT TO VAN DYK ROAD. TURN RIGHT TO BARRY MARAIS ROAD AND TURN RIGHT TO R23 TO HEIDELBERG, RETURN VIA SAME ROADS AS FORWARD JO			
12.5	FROM TERMINU OFF-RAMP AND LANGSNEK STF STANDERTON ( AND PROCEED NIGEL, R51 TO 3 SECOND AVENI AND TURN RIGH RIGHT TO PAUL AND TURN RIGH AND TURN LEFT STREET AND TU	TURN LEFT TO N11 (NATIONAL ROAD) TO VOLKSRUST IEET, VOLKSRUST. PROCEED TILL JOUBERT STREET AI NO PICKING UP OR DROPPING OFF IN STANDERTON). I TILL LOMBARD STREET AND TURN LEFT TO R23 TO HE SPRINGS, PROCEED AND TURN LEFT TO N17 AND TURN LE TURN RIGHT TO SPRINGS TAXI RANK (DROP OFF ON IT TO SECOND STREET AND TURN LEFT TO FOURTH AI KRUGER AND TURN LEFT TO MAIN REEF ROAD AND TI TO DENCONI STATION TAXI RANK. FROM BENONI STA TO LANCASTER ROAD, TURN RIGHT TO BIRMINGHAM	(NO PICKING ND TURN LEF PROCEED TII IDELBERG (N N LEFT TO R2 I FORWARD VENUE AND F URN LEFT TC TION TAXI RA ROAD TURN MARAIS ROAL	LAND STREET AND TURN LEFT TO ALLEN STREET. PROCEED TILL UP OR DROPPING OFF IN VOLKRUST). FROM N11 PROCEED TILL T TO DAN PIENAAR STREET AND TURN RIGHT TO R23 TO L BOTHA STREET, STANDERTON. PROCEED TILL HANDEL STREET O PICKING UP OR DROPPING OFF IN HEIDELBERG), PA2 PAST 9 TO SPRINGS AND TURN LEFT TO ERMELO ROAD. PROCEED TILL JOURNEY ONLY). FROM THERE TURN RIGHT TO FIRST STREET PROCEED TILL R29. PROCEED TILL R51 TO BENONI AND TURN WILSTEARD AVENUE AND TURN LEFT TO HARPUR EVE STREET INK TURN TO LUTON ROAD AND TURN RIGHT TO LIVERPOOL ROAD RIGHT TO LINCOLN STREET TURN LEFT TO COMMISSIONER D AND TURN RIGHT TO R23 TO HEIDELBERG, RETURN VIA SAME

		transport	GAZETTE
Sh		Department:	LGKZNG49-2023-MAR
- <		Transport Province of KwaZulu-Natal	REGION: ALL
12.6	2202BS2100F50	0050319 - OSIZWENI TO NEWCASTLE	
	FROM SECTION	C OSIZWENI (BOB?S SHOPPING COMPLEX).	
	ROUTES		
	PROCEED TILL INTERSECTION (B) TURN RIGHT TO POLICE STA TURN RIGHT, PI (C) PROCEED T EGAGASINI GEN	NTERSECTION AND TURN RIGHT TO FIVE STAR SHOPP AND TURN RIGHT TO EMPOMPINI CENTRE THEN TURN TO LONG HOMES AREA, PROCEED AND TURN LEFT TO TION ROAD AND ON THE INTERSECTION TURN LEFT TO ROCEED AND TURN LEFT TO EMPOMPINI, TURN LEFT TO O SSIZWENI HIGH SCHOOL TURN LEFT AND TURN RIGH	TOP RANK, PROCEED UNTIL VALLEY CAFÉ INTERSECTION AND TURN RIGHT WARD SIX, ZAMAZAMA, PROCEED TILL MAKHASANA INTERSECTION AND
	TO NEWCASTLE	L.	
	TO LADYSMITH AND RETURN. B) PROCEED FF PROCEED TILL ROAD, ALLEN S TERMINUS AND	ROAD, ALLEN STREET AND TURN LEFT TO KIRKLAND S OM MATHUKUSA INTERSECTION WITH (R34) NEWCASTI THE LEFT OFF-RAMP TO ALBERT WESSEL DRIVE AND P	LE ROAD TILL N11 (NATIONAL ROAD) TURN TO LEFT TO N11 THEN TURN RIGHT TREET TURN RIGHT TO VOORTREKKER ROAD AND TO NEWCASTLE TERMINUS LE ROAD TILL INTERSECTION TURN RIGHT TO N11 (NATIONAL ROAD) AND ROCEED TO THE THIRD INTERSECTION AND TURN RIGHT TO LADYSMITH KLAND STREET, TURN RIGHT TO VOORTREKKER ROAD TO NEWCASTLE
12.7	2202BS2202BQ0	0151424 - OSIZWENI TO UTRECHT	
	NEWCASTLE TE	RMINUS TO SURBURBS (MAKHISHINI).	
	TO ALLEN STRE DRIVE AND TUF DRAKENSBURG MURCHISION R (B). ON DRAKEN	ET PROCEED TILL DRAKENSBERG ROAD INTERSECTIO N RIGHT TO VON ECK STREET, TURN LEFT TO AQUAMA ROAD ON THE INTERSECTION TURN TO VICTORIA ROA DAD ON THE SECOND INTERSECTION TURN RIGHT TO V	TO KIRKLAND STREET AND PROCEED TILL INTERSECTION AND TURN LEFT N AND LEFT TO DRAKENSBERG ROAD PROCEED AND TURN LEFT TO TUGELA RINE STREET AND TURN RIGHT TO AMETHYS AND TURN RIGHT TO D PROCEED TILL HARDWICK STREET INTERSECTION A ND TURN RIGHT TO 'OORTREKKER STREET PROCEED TILL NEWCASTLE TERMINUS AND RETURN. & ROAD AND PROCEED BETWEEN BARRY HERTZOG PARK AND MAJUBA PARK BERG ROAD AND RETURN TO TERMINUS.
12.8	2202BS2202BQ0	0151425 - OSIZWENI TO KWA MADAKANE TERMINUS.	
	MAFAHLAWANE	AND KWA MHLABA AREA AND PROCEED TILL SKAAN AI	A TILL YOU CROSS NTENDEKA RIVER PROCEED TO MOVE BETWEEN TEA VIA RAMLAAN STORE TILL YOU CROSS MBABANE RIVER AND PROCEED LL BLACKBANL SCHOOL AREA, FAIRBREEZE EMFUNDWENI AREA PROCEED TO OSIZWENI.
12.9	2202BS2202BR0	0151426 - OSIZWENI TO MADADENI.	
	MSOMI PROCEE HIGH SCHOOL, STRAIGHT TO S PROCEED TILL INTERSECTION AND TURN LEFT SHOPPING COM AREA AND PRO MAGISTRATE R (B). ON MADADO INTERSECTION INTERSECTION INTERSECTION PROCEED VIA INTERSECTION	D AND TURN RIGHT TO KWA ? MAKHANYA ROAD PROC PROCEED TILL INTERSECTIO AND TURN RIGHT TO EMP EVENTIEN, THEKU NINE MILES AND PROCEED TILL ON T NDUSTRIAL AREA SECTION AND PROCEED BETWEEN S AND TURN LEFT TO SECTION 6 BOUNDARY ROAD BETW TO AMAZULU HIGH SCHOOL ROAD AND ON THE INTER IPLEX ON THE INTERSECTION TURN RIGHT AND PROCE CEED TILL CLINIC INTERSECTION AND TURN LEFT BETW DAD AND PROCEED TILL MAGISTRATE AREA AND RETU NI IPNDUSTRIAL AREA INTERSECTION TURN LEFT TO M AND TURN RIGHT TO MADADENI HOSPITAL AND PROCE AND TURN LEFT TO CHECKERS ROAD AND PROCEED T TION AND TURN LEFT TO MAGISTRATE AREA AND RETU VTERSECTION TURN RIGHT TO BLAAWBOSCH AREA AN TURN LEFT TO SECTION 7 ROAD PROCEED TILL SECTIC IADDDA SHOPPING COMPLEX AND TURN LEFT TO AMA- TURN RIGHT AND PROCEED AND TURN LEFT TO AMA-	IADADENI BOUNDARY ROAD AND PROCEED TILL MADADENI HOSPITAL ED TILL ZENZELE COMPLEX INTERSECTION AND PROCEED TILL LL CLINIC INTERSECTION AND TURN LEFT BETWEEN SECTION 2 AND 3 ROAD

		<b>transport</b> Department: Transport Province of KwaZulu-Natal		GAZETTE LGKZNG49-2023-MAR REGION: ALL
1)	Application Nun	nber: APP0151958	2)	Gazette Number: LGKZNG49-2023-MAR
3)	Applicant: BM M ID NO. 65022604 Association: SIV		4)	Applicant Address: 2659 KHULULA BRIDALE DRIVE NEWLANDS WEST 4037
5)	Existing Licence ID NO. NOT APF	e Holder: NOT APPLICABLE PLICABLE	6)	Existing Licence Holder Address: NOT APPLICABLE
7)	Type of applicat	ion: NEW OPERATING LICENCE	8)	Operating Licence Number: LGKZN1403001723
9)	Vehicle Type: M	INIBUS TAXI	10)	1 X 9-16 (SEATED) + 0 (STANDING)
11)	Region: GREAT	ER NORTH		
12.1	A. FORWARD JC 1. SIYANDA EAS' SPRINGFIELD P, QUEEN STREET 2. SIYANDA INTO ROAD, INTO SOI CORNER OF OLI 3. SIYANDA TON UMNGENI ROAD WARWICK AVEN 4. SIYANDA EAS SOLDIERS WAY B.RETURN ROU 1. FROM RANK I ROAD, INTO INA 2. FROM TAXI R, CANONGATE RC MALANDELA RO 3. FROM TAXI R, UMNGENI ROAD	F AND WEST INTO MALANDELA ROAD, INTO INAN ARK INTO SEACOW LAKE ROAD, RIGHT INTO NOT NIGHT INTO RUSSEL STREET TO LEOPOLD STR MALANDELA ROAD, TO NEWLANDS EAST DRIVE DIERS WAY, RIGHT INTO QUEEN STREET INTO F DUTCH AND WARWICK AVENUE IN ETNA LANE. IALANDELA ROAD INTO NEWLANDS EAST DRIVE (M19) BECOMING UMNGENI ROAD (R102) INTO S UE AND END AT SIYANDA RANK AT ETNA LANE. T AND WEST TO MALANDELA ROAD, TO INANDA I INTO LEOPOLD STREET INTO WARWICK AVENU TE: DURBAN TO SIYANDA NTO WARWICK AVENUE, RIGHT INTO ALICE STRE NDA HIGHWAY (M21), TO INANDA ROAD, INTO MA ANK INTO WARWICK AVENUE, RIGHT INTO ALICE DAD, INTO N3, INTO N2, INTO M19/M21, OFF RAMP AD TO SIYANDA EAST & WEST TAXI RANK.	ATH COAST (R102), IEET, RIGHT TURN INTO QUEEN NAN RUSSEL STREET, TO DOLDIERS WAY, QUI ROAD TO M19, INTO E AND END AT SIYA EET, LEFT INTO ALE LANDELA ROAD TO STREET, RIGHT IN P LEFT INTO INANDA T INTO OLD FORT F	BERT STREET, INTO UMNGENI ROAD, LEFT INTO SEA COW LAKE

×.	2%	tuananaut		0475775	
2		transport Department:		GAZETTE	
2		Transport		LGKZNG49-2023-MAR	
	ANALSSINGUE SAME	Province of KwaZulu-Natal		REGION: ALL	
1)	Application Nun	nber: APP0151964	2)	Gazette Number: LGKZNG49-2023-MAR	
3)	Applicant: MP M ID NO. 62120655		4)	Applicant Address: PO BOX 51999	
		SIZWENI TAXI ASSOCIATION		OSIZWENI	
5)	Existing Licence ID NO. NOT APF	e Holder: NOT APPLICABLE PLICABLE	6)	2953 Existing Licence Holder Address: NOT APPLICABLE	
7)	Type of applicat	ion: NEW OPERATING LICENCE	8)	Operating Licence Number: NOTAVAILABLE	
9)	Vehicle Type: M	INIBUS	10)	1 X 15 (SEATED) + 0 (STANDING)	
11)	Region: AMAJU				
12.1		0151428 - NEWCASTLE TO BENONI		AND STREET AND PROCEED TILL INTERSECTION AND TURN LEFT	
	PROCEED TILL STREET IN STAP KOC STREET AN R29 TO SPRING: TO FIRST STREE BENONI AND TU HARPUREVA ST LIVERPOOL RO/ TO COMMISSIOI R51 TO FRANKE TO R31 TOP VER	IOUBERT STREET AND TURN LEFT TO DAN PIENA, VDERTON, PROCEED TILL HANDER STREET AND P ID TURN LEFT TO BOUMANN STREET AND TURN L S AND TURN LEFT TO ERMELO ROAD, PROCEED T ET AND TURN RIGHT TO SECOND STREET AND TU RN RIGHT TO PAUL KRUGER AND TURN LEFT TO I REET AND TURN RIGHT TO BENONI RANK NEAR T VD AND TURN LEFT TO LANCHESTER ROAD, TURN VER STREET, TURN LEFT VAN DYK, TURN RIGHT TO ORD PROCEED AND TURN RIGHT TO NATO WARE	AR STREET AND T (ROCEED TILL LON EFT TO R50 TO LE EFT TO R50 TO LE ILL SECOND AVEN RN LEFT TO FOUM MAIN REEF ROAD HE STATION FROM O BARRY MARIAS DEN. FROM WARDE RSECTION TURN	INAL ROAD PROCEED TILL LANGSNEK STREET IN VOLKSRUST, URN RIGHT TO R23 TO STANDERTON PROCEED TILL BOTHA MBARD STREET AND TURN LEFT TO R23 TO HEILDBERG TURN TO ANDRA. PROCEED AND TURN LEFT TO N17 AND TURN LEFT TO IUE AND TURN RIGHT TO TAXI ? RANK FROM THERE TURN RIGHT ITH AVENUE. PROCEED TILL R29 AND PROCEED TILL R51 TO AND TURN LFT TO WILSTAERD AVENUE TURN LEFT TO I BENONI TURN RIGHT TO LITON ROAD AND TURN RIGHT TO IGHAM ROAD AND TURN RIGHT TO LINCOLN STREET TURN LEFT ROAD AND TURN RIGHT TO R23 TO HEILDBERG PROCEED TILL EN TURN RIGHT TO R103 AND TURN RIGHT RIGHT TO ALLEN STREET TURN RIGHT TO KIRKLAND ROAD AND IUS.	
12.2	2100F52100F500	047716 - OSIZWENI TO NEWCASTLE			
	<ul> <li>(A) OSIZWENI TAXI ASSOCIATION ROUTES TO NEWCASTLE STARTING POINTS</li> <li>1. FROM SECTION C OSIZWENI (BOB'S SHOPPING COMPLEX).</li> <li>(A) TURN LEFT TO KHUZANI SHOPPING COMPLEX ON THE INTERSECTIONTURN LEFT TO MSOMI, PROCEED AND TURN RIGHT TO MAKHANYA ROAD, PROCEED TILL INTERSECTION AND TURN RIGHT FIVE STAR SHOPPINGCENTRE, TURN LEFT TO XOLANI HIGH SCHOOL ROAD, PROCEED TILLINTERSECTION AND TURN RIGHT TO EMPOMPINI CENTRE THEN TURNLEFT TO (R34) NEWCASTLE ROAD.</li> <li>(B) TURN RIGHT TO LONG HOMES AREA, PROCEED AND TURN LEFT TO TOPRANK, PROCEED UNTIL VALLEY CAFE INTERSECTION AND TURN RIGHT POLICE STATION ROAD AND ON THE INTERSECTION TURN LEFT TO (R34)NEWCASTLE ROAD.</li> <li>(C) PROCEED AND TURN LEFT TO EMPOMPINI, TURN LEFT TO (R34)NEWCASTLE ROAD.</li> <li>(C) PROCEED AND TURN LEFT TO EMPOMPINI, TURN LEFT TO (R34)NEWCASTLE ROAD.</li> <li>(C) PROCEED TO OSIZWENI HIGH SCHOOL TURN LEFT AND TURN RIGHT TOTOP RANK, PROCEED TILL VALLEY CAFE INTERSECTION, PROCEEDTILL EGAGSINI GENERAL DEALER, PHUMLA MOASHI GENERAL DEALER, MAKHASANA GENERAL DEALER PROCEED AND TURN LEFT TO EMPOMPINIARE AND TURN LEFT TO (R34)NEWCASTLE ROAD.</li> </ul>				
				L N11 (NATIONAL ROAD)TURN TO LEFT TO N11 THEN TURNRIGHT	
	TÓ LADYSMITH RETURN. (B) PROCEED FF ANDPROCEED T ROAD,ALLEN ST TERMINUS AND	ROAD, ALLEN STREET AND TURN LEFT TOKIRKLAI ROM MATHUKUSA INTERSECTION WITH (R34) NEW ILL THE LEFT OFF-RAMP TO ALBERT WESSEL DRI	ND STREET TURN /CASTLEROAD TIL VE ANDPROCEED & KIRKLAND STREE ENI.	RIGHT TO VOORTREKKER AND TO TO NEWCASTLE TERMINUS AND LINTERSECTION TURN RIGHT TO N11 (NATIONAL ROAD) TO THE THIRD INTERSECTION AND TURN RIGHT TOLADYSMITH ET TURN RIGHT TO VOORTREKKER ROADTO NEWCASTLE	
12.3	2100F52100F500	047717 - NEWCASTLE SUBURBS (EMAKHISINI) TO	NEWCASTLE		
	NEWCASTLE SUBURBS (EMAKHISINI) ROUTES CONDITIONS:PASSENGERS ARE LOADED AND OFF-LOADED ANYWHERE AT THEIR REQUEST.STARTING POINT NEWCASTLE TERMINUS FROM TERMINUS TURN LEFT TO VOORTREKKER ROAD AND TURN LEFT TO ALLEN STREET, PROCEED UNTIL DRAKENSBERG ROAD INTERSECTION AND TURN RIGHT TO DRAKENSBERG ROAD, PROCEED AND TURN LEFT TO TUGELA DRIVE AND TURN RIGHT TO VON ECK STREET, TURN LEFT TO AQUA-MARINE STREET AND TURN RIGHT TO AMETHYS STREET TURN RIGHT TO DRAKENSBERG ROAD, ON THE INTERSECTION TURN NO VICTORIA ROAD, PROCED TILL HARDWICK STREET INTERSECTION AND TURN RIGHT TO MURCHISON ON THE SECOND INTERSECTION TURN RIGHT TO VOORTREKKER STREET, PROCEED TILL NEWCASTLE TERMINUS.				
12.4	2100F52100F500	047719 - OSIZWENI TO NEWCASTLE			
	PÓAD TILL ALBE TURN LEFT TO S WESSEL DRIVE NEAR CEMETEF MURCHISON ST VOORTREKKER (B) (I)PROCEED TO LADYSMITH AND RETURN. (II)PROCEED FR PROCEED TILL <sup>3</sup>	IRT WESSEL DRIVE ON THE THIRD INTERSECTION STEPHENSON STREET, PROCEED TILL INTERSECT INTERSECTION, THEN TURN RIGHT TO FARADAY S IY AND TURN LEFT TO VAN DER BIJLROAD AND TL REET ON SECOND INTERSECTION TURN RIGHT TO ROAD AND PROCEED TILL NEWCASTLE TERMINU FROM MATHUKUSA INTERSECTION WITH (R34) NE ROAD, ALLEN STREET AND TURN LEFT TOKIRKLAI OM MATHUKUSA INTERSECTION WITH (R34) NEW ITHE LEFT OFF-RAMP TO ALBERT WESSEL DRIVE A TREET AND TURN LEFT TO EITHER MURCHISON O	I TURN RIGHT TO I TION AND TURN LE TITREET AND TURN JRN RIGHT TO HAP O ALLEN STREET A S AND RETURN TO WCASTLEROAD T ND STREET TURN CASTLE ROAD TILL IND PROCEED TO	HT TO NEWCASTLE INDUSTRIAL, PROCEED WITH ASIPHEPHE DIESEL STREET AND TURN RIGHT TO GUTENBERG ROAD AND FFT TO MARCONI DRIVE, PROCEED AND TURN RIGHT TO ALBERT I RIGHT TO INDUSTRIA STREET, PROCEED TILL INTERSECTION ROWICK STREET TURN LEFT TO EITHER HARDING STREET OR ND TURN LEFT TO KIRKLAND STREET AND TURN RIGHT TO O SIZVENI. ILL N11 (NATIONAL ROAD) TURN LEFT TO N11 THEN TURNRIGHT RIGHT TO VOORTREKKER ROAD AND TO NEWCASTLE TERMINUS L INTERSECTION TURN RIGHT TO N11 (NATIONAL ROAD) AND THE THIRD INTERSECTION AND TURN RIGHT TO LADYSMITH EET, TURN RIGHT TO VOORTREKKER ROAD TO NEWCASTLE	
12.5	FROM SIZWE TA ALONG LADYSM ALONG KERK ST	IITH ROAD,LEFT INTO R23 RIGHT INTO UTRECHT F IREET TO THE STATION TAXI RANK IN VRYHEID AN R AGREEMENT RESTRICTION : BETWEEN NEWCAS	ROAD RIGHT INTO ND RETURN OVER	URCHISON STREET RIGHT INTO ALLEN STREET CONTINUE R34 LEFT AT BLOOD RIVER TO R34 INTO VRYHEID CONTINUE THE SAME ROUTE.TIME TABLE: AS AND WHEN REQUIRED D NO PERSONS WILL BEPICKED UP AND ALSO BETWEEN VRYHEID	

	24	transport	0 A 7 F T F
M		transport	GAZETTE
Sh		Department: Transport	LGKZNG49-2023-MAR
	ANNUAL SUIT	Province of KwaZulu-Natal	REGION: ALL
12.6	2100F52100F600	0047718 - OSIZWENI TO KWAMDAKANE	
	MOVE BETWEEL CROSS MBABAN	N MAFAHLAWANE AND (42) OR INVERNES NE RIVER NEAR SPOOKMILL FARM AND F	KKERWATER AREA TILL YOU CROSS THE BRIDGE OF NTENDEKA RIVER. CONTINUE AND S AREA. PROCEED TILL SKRAAM AREA NEAR RAMLAN STORE AND PROCEED TILL YOU ROCEED TILL SPRINGBOKLAAGTE, PROCEED TILL BLACKBANK PRIMARY SCHOOL, SCHOOL, PROCEED TILL ANNIEVALE AREA TILL MDAKANE TERMINUS AND BACK TO
12.7	2202BQ1100171	0189156 - NEWCASTLE TO BENONI	
	LONG DISTANC	E NEWCASTLE TO BENONI AND BACK ST	ARTING POINT
	LEFT TO ALLEN VOLKRUST). FR AND TURN RIGH PROCEED TILL I IN HEIDELBERG ERMELO ROAD. TURN RIGHT TC R51 TO BENONI TO HARPUR EVI RIGHT TO LIVEF LEFT TO COMM	STREET. PROCEED TILL OFF-RAMP AND OM N11 PROCEED TILL LANGSNEK STRE IT TO R23 TO STANDERTON (NO PICKING HANDEL STREET AND PROCEED TILL LOI ), R42 PAST NIGEL, R51 TO SPRINGS, PR PROCEED TILL SECOND AVENUE TURN O FIRST STREET AND TURN RIGHT TO SE AND TURN RIGHT TO PAUL KRUGER ANN E STREET AND TURN RIGHT TO BENONI I RPOOL ROAD AND TURNLEFT TO LANCAS ISSIONER STREET AND TURN LEFT TO Y.	US TURN LEFT TO VOORTREKKER STREET AND TURN LEFT TO KIRKLAND STREET AND TURN TURN LEFT TO N11 (NATIONAL ROAD) TO VOLKSRUST (NO PICKING UP OR DROPPING OFF IN ET, VOLKSRUST. PROCEED TILL JOUBERT STREET AND TURN LEFT TO DAN PIENAAR STREET UP OR DROPPING OFF IN STANDERTON). PROCEED TILL BOTHA STREET, STANDERTON. 18ARD STREET AND TURN LEFT TO R23 TO HEIDELBERG (NO PICKING UP OR DROPPING OFF OCEED AND TURN LEFT TO N17 AND TURN LEFT TO R29 TO SPRINGS AND TURN LEFT TO RIGHT TO SPRINGS TAXI RANK (DROP OFF ON FORWARD JOURNEY ONLY). FROM THERE COND STREET AND TURN LEFT TO FURTH AVENUE AND PROCEED TILL R29. PROCEED TILL TURN LEFT TO MIN REFF ROAD AND TURN LEFT TO WILSTEARD AVENUE AND TURN LEFT TO TURN LEFT TO MIN REFF ROAD AND TURN LEFT TO WILSTEARD AVENUE AND TURN LEFT TATION TAXI RANK, FROM BENONI STATION TAXI RANK TURN TO LUTON ROAD AND TURN TER ROAD, TURN RIGHT TO BIRMINGHAM ROAD TURN RIGHT TO LINCOLN STREET TURN IN DYK ROAD. TURN RIGHT TO BARRY MARAIS ROAD AND TURN RIGHT TO R23 TO OURNEY VIA HEIDELBERG, STANDERTON, VOLKSRUST.
12.8	2202BQ2100F50	0189159 - NEWCASTLE TO NEWCASTLE S	UBURBS (EMAKHISINI)
	AND TURN RIGH AQUA-MARINE S ROAD, PROCEE	HT TO DRAKENSBERG ROAD, PROCEED A STREET AND TURN RIGHT TO AMETHYS S	ND TURN LEFT TO ALLEN STREET, PROCEED UNTIL DRAKENSBERG ROAD INTERSECTION ND TURN LEFT TO TUGELA DRIVE AND TURN RIGHT TO VON ECK STREET, TURN LEFT TO TREET TURN RIGHT TO DRAKENSBERG ROAD, ON THE INTERSECTION TURN TO VICTORIA N AND TURN RIGHT TO MURCHISON ON THE SECOND INTERSECTION TURN RIGHT TO RMINUS.
		ASSENGERS ARE LOADED AND OFF-LOA	DED ANYWHERE AT THEIR REQUEST.
12.9	FROM TERMINU OFF-RAMP ANU LANGSNEK STR STANDERTON (I AND PROCEED NIGEL, R51 TO S SECOND AVENU AND TURN RIGH RIGHT TO PAUL AND TURN RIGH AND TURN RIGH AND TURN RIGH STREET AND TU ROADS AS FOR	TURN LEFT TO N11 (NATIONAL ROAD) TO IEET, VOLKSRUST. PROCEED TILL JOUBE NO PICKING UP OR DROPPING OFF IN ST TILL LOMBARD STREET AND TURN LEFT SPRINGS, PROCEED AND TURN LEFT TO JE TURN RIGHT TO SPRINGS TAXI RANK. IT TO SECOND STREET AND TURN LEFT KRUGER AND TURN LEFT TO MAIN REEF IT TO BENONI STATION TAXI RANK. FROI IT TO LANCASTER ROAD, TURN RIGHT TO JRN LEFT TO VAN DYK ROAD. TURN RIGH WARD JOURNEY VIA HEIDELBERG, STAN	AND TURN LEFT TO KIRKLAND STREET AND TURN LEFT TO ALLEN STREET. PROCEED TILL VOLKSRUST (NO PICKING UP OR DROPPING OFF IN VOLKRUST). FROM N11 PROCEED TILL RT STREET AND TURN LEFT TO DAN PIENAAR STREET AND TURN RIGHT TO R23 TO ANDERTON). PROCEED TILL BOTHA STREET, STANDERTON. PROCEED TILL HANDEL STREET TO R23 TO HEIDELBERG (NO PICKING UP OR DROPPING OFF IN HEIDELBERG), R42 PAST STA AND TURN LEFT TO R29 TO SPRINGS AND TURN LEFT TO ERMELO ROAD. PROCEED TILL DROP OFF ON FORWARD JOURNEY ONLY). FROM THERE TURN RIGHT TO FIRST STREET TO ROURTH AVENUE AND PROCEED TILL R29. PROCEED TILL R51 TO BENONI AND TURN ROAD AND TURN LEFT TO WILSTEARD AVENUE AND TURN LEFT TO HAPPUR EVE STREET I BENONI STATION TAXI RANK TURN TO LUTON ROAD AND TURN RIGHT TO LIVERPOOL ROAD BIRMINGHAM ROAD TURN RIGHT TO LINCOLN STREET TURN LEFT TO COMMISSIONER T TO BARRY MARAIS ROAD AND TURN RIGHT TO R23 TO HEIDELBERG, RETURN VIA SAME DERTON, VOLKSRUST.
12.10		00151424 - OSIZWENI TO UTRECHT	
		RMINUS TO SURBURBS (MAKHISHINI).	
12.11	TO ALLEN STRE DRIVE AND TUR DRAKENSBURG MURCHISION R (B). ON DRAKEN PROCEED TILL I	ET PROCEED TILL DRAKENSBERG ROAD IN RIGHT TO VON ECK STREET, TURN LE I ROAD ON THE INTERSECTION TURN TO OAD ON THE SECOND INTERSECTION TU ISBERG INTERSECTION TURN RIGHT TO	IND TURN LEFT TO KIRKLAND STREET AND PROCEED TILL INTERSECTION AND TURN LEFT INTERSECTION AND LEFT TO DRAKENSBERG ROAD PROCEED AND TURN LEFT TO TUGELA T TO AQUAMARINE STREET AND TURN RIGHT TO AMETHYS AND TURN RIGHT TO VICTORIA ROAD PROCEED TILL HARDWICK STREET INTERSECTION A ND TURN RIGHT TO RIGHT TO VOORTREKKER STREET PROCEED TILL NEWCASTLE TERMINUS AND RETURN. DRAKENSBERG ROAD AND PROCEED BETWEEN BARRY HERTZOG PARK AND MAJUBA PARK O DD DRAKENSBERG ROAD AND RETURN TO TERMINUS.
12.11			RWATER AREA TILL YOU CROSS NTENDEKA RIVER PROCEED TO MOVE BETWEEN
	MAFAHLAWANE TO MOVE BETW	AND KWA MHLABA AREA AND PROCEED	TILL SKAAN AREA VIA RAMLAAN STORE TILL YOU CROSS MBABANE RIVER AND PROCEED E PROCEED TILL BLACKBANL SCHOOL AREA, FAIRBREEZE EMFUNDWENI AREA PROCEED
12.12		0151426 - OSIZWENI TO MADADENI.	
	MSOMI PROCEE HIGH SCHOOL, STRAIGHT TO S PROCEED TILL INTERSECTION AND TURN LEFT SHOPPING COM MAGISTRATE RI (B). ON MADADD INTERSECTION INTERSECTION PROCEED VIA M INTERSECTION	ED AND TURN RIGHT TO KWA ? MAKHANN PROCEED TILL INTERSECTIO AND TURN EVENTIEN, THEKU NINE MILES AND PROC INDUSTRIAL AREA SECTION AND PROCE AND TURN LEFT TO SECTION 6 BOUNDA TO AMAZULU HIGH SCHOOL ROAD AND IPLEX ON THE INTERSECTION TURN RIG CEED TILL CLINIC INTERSECTION AND TI OAD AND PROCEED TILL MAGISTRATE AI AND TURN RIGHT TO MADADENI HOSPIT AND TURN LEFT TO CHECKERS ROAD AI TION AND TURN LEFT TO CHECKERS ROAD AI NTERSECTION TURN RIGHT TO BLAAWBO TURN LEFT TO SECTION 7 ROAD PROCE ILURN LEFT TO SECTION 7 ROAD PROCE INDOAS SHOPPING COMPLEX AND TURN TURN LIGHT AND PROCEED AND TURN I TION 2 AND 3 ROAD PROCEED TILL INTER	IRN LEFT TO MADADENI BOUNDARY ROAD AND PROCEED TILL MADADENI HOSPITAL AL AND PROCEED TILL ZENZELE COMPLEX INTERSECTION AND PROCEED TILL ID PROCEED TILL CLINIC INTERSECTION AND TURN LEFT BETWEEN SECTION 2 AND 3 ROAD





12.13 2202BS2202BS00151427 - OSIZWENI TO KWA MHLABA.

FROM OSIZWENI SHOPPING COMPLEX (SCORE AND SHOPRITE STORE) TURN LEFT TO POLICE STATION AND PROCEED TILL VALLEY CAFÉ INTERSECTION AND TUN TO TOP RANK AND PROCEED AND TURN RIGHT AND MOVE BETWEEN LONGHOMES TO OSIZWENI HIGH SCHOOL PROCEED BETWEEN SECTION E AND D PROCEED VIA CJB SHOPPING COMPLEX PROCEED AND TURN RIGHT TO FULATHELA AREA PROCEED VIA INVERNESS PRIMARY SCHOOL, PROCEED BETWEEN FULATHELA VIA KWA ? MHLABA ROAD AND PROCEED TILL KWA ? MHLABA AREA AND RETURN TO OSIZWENI.

		<b>transport</b> Department: Transport Province of KwaZulu-Natal		<b>GAZETTE</b> LGKZNG49-2023-MAR REGION: ALL
1)	Application Nun	nber: APP0151971	2)	Gazette Number: LGKZNG49-2023-MAR
3)	Applicant: S KH ID NO. 92041563 Association: KW		4)	Applicant Address: A4711 MZILILI ROAD KWANDENGEZI 3607
5)	Existing Licence ID NO. 82111556	e Holder: NS KHANYILE S11085	6)	Existing Licence Holder Address: A 4711 MZWILILI ROAD KWA-NDENGEZI DURBAN KWA-ZULU NATAL 3601
7)	Type of applicat	ion: DECEASED TRANSFER	8)	Operating Licence Number: LGKZN1503002751
9)	Vehicle Type: M	INIBUS	10)	1 X 15 (SEATED) + 0 (STANDING)
11)	Region: DURBA	N WEST		
12.1	FROM KWANDE INTO THE M1, PI TURN RIGHT INT KWANDENGEZI ROAD, TURN LE SHEPSTONE RC	ROCEED INTO AND ALONG RICHMOND ROAD, INTO V TO ANDERSON STREET TAXI RANK IN PINETOWN, AN TO NEW GERMANY AND RETURN: FROM KWANDENG FT INTO THE M1, PROCEED INTO AND ALONG RICHM	VESTMEAD AND D RETURN TO H EZI TAXI RANK OND ROAD, INT DERSON STREE	RICHMOND ROAD (MR518 WHICH BECOMES MR468), TURN LEFT DEACK INTO RICHMOND ROAD, INTO AND ALONG OLD MAIN ROAD, (WANDENGEZI TAXI RANK AND RETURN USING THE SAME ROUTE. IN TOM-TOM ROAD, RIGHT INTO AND ALONG OLD RICHMOND 'O AND ALONG OLD MAIN ROAD, INTO CROMPTON STREET, INTO T TAXI RANK ALONG CROMPTON STREET, LAUTH ROAD, NDENGEZI TAXI RANK USING THE SAME ROUTE.
12.2	2206RK21004R0 FROM KWANDEI HIGHWAY IN AN WARWICK AVEN NGEZI TAXI RAN 2.2 FROM KWAN LEFT INTO MUSEL WESTERN FREE INTO RUSSEL S	0048106 - KWANDENGEZI TO DURBAN METRO NGEZI TAXI RANK IN TOM-TOM ROAD, RIGHT INTO AI EASTERLY DIRECTION AND PROCEED INTO GRIMSE IUE, INTO ALICE STREET, LEFT INTO LEOPOLD STRE IK GENERALLY ALONG THE SAME ROOUTE IN THE O IDENGEZI TAXI RANK IN TOM-TOM ROAD, RIGHT INTT "ROCEED INTO AND ALONG RICHMOND ROAD TO TH WAY (EAST) INTO OLD DUTCH ROAD, INTO ALICE ST	ID ALONG OLD Y ROAD, INTO S ET AND PROCE PPOSITE DIREC ) AND ALONG ( E ON-RAMP G REET, INTO SO TO CANNONG/	MAIN ROAD, INTO THE M1 WHICH BEBOMCES HIGGINSON SOUTH COAST ROAD, INTO M7, INTO UMBILO ROAD, INTO ED TO CANNONGATE TAXI RANK, AND RETURN TO KWANDE-

		<b>transport</b> Department: Transport		GAZETTE LGKZNG49-2023-MAR
	ALLER SUIT	Province of KwaZulu-Natal		REGION: ALL
1) 3)	Applicant: LG N ID NO. 4905225		2) 4)	Gazette Number: LGKZNG49-2023-MAR Applicant Address: P O BOX 18 INGONGO KWAZULU-NATAL
5)	Existing Licence ID NO. NOT API	<b>e Holder:</b> NOT APPLICABLE PLICABLE	6)	2944 Existing Licence Holder Address: NOT APPLICABLE
7) 9) 11)	Type of applica Vehicle Type: N Region: AMAJU		8) 10)	<b>Operating Licence Number:</b> LGKZN0103000116 1 X 15 (SEATED) + 0 (STANDING)
12.1	FROM NEWCAS			ENTER VOORTREKKER STREET TURN LEFT AT KIRKLAND STREET, I, TURN LEFT ENTER LADYSMITH APPROVED TAXI RANK RETURN
12.2	FROM NEWCAS AND TURN LEF ERMELO WITH	T TO JOIN N11 ROAD TO VOLKRUST ENTER TO VOLKE	RUST WITH LAIN	TO 34 KIRKLAND STREET AND TURN LEFT TO 31 ALLEN STREET IGSNEK STREET AREMESFORT ENTER WITH N11 ROAD TO FT TO ENNIS STREET AND TURN RIGHT TO NAUDE STREET TO
12.3	FROM NEWCAS AND TURN LEF AMABOLA ENTE	T VOLKRUST ROAD N11 ROAD TO VOLKRUST WITH LA ER WITH R543 TO PIET RETIEF ENTER WITH KRUGER	AINGSNEK STRE STREET AND TI	TO R34 KIRKLAND STREET AND TURN LEFT TO 31 ALLEN STREET EET AND TURN RIGHT TO ROAD R543 TO WAKKERSTROOM TO JRN WITH WEST END STREET AND TURN LEFT WITH BRAND N PIET RETIEF AND RETURN USING THE SAME ROUTE.
12.4	FROM NEWCAS ENTER VOLKRU R39 TO MARGE CLER STREET	JST WITH LAINGSNEK STREET TO AMESFOORT N11 E ZON ENTER WITH R39 TURN RIGHT TO R17 TURN LEF	NTER WITH SC T TO R39 TO BI DAD TO WITBAN	O 34 KIRKLAND STREET AND TURN LEFT INTO 31 ALLEN STREET HEOING STREET TURN LEFT TO SYBRAND VAN NIE KERK STREET ETHAL ENTER WITH R545 CHURCH STREET TURN RIGHT WITH IK ENTER WITH PROVINCIAL STREET TURN RIGHT TO ITBANK TAXI RANK AND RETURN.
12.5	FROM NEWCAS			# KIRKLAND STREET TURN LEFT TO 31 ALLEN STREET AND TURN RN RIGHT WITH CILLERS STREET TO APPROVED VREDE TAXI
12.6	2100F51205S21	0057657 - NEWCASTLE TO VEREENIGING		
	AND TURN LEF	T TO ROAD R34 TURN RIGHT TO R103 AND TURN LEF	T TO R51 AND T AND TURN LEFT	TO 34 KIRKLAND STREET AND TURN LEFT TO 31 ALLEN STREET URN RIGHT TO ROAD N3 AND TURN LEFT R54 TO VEREENIGING TO UNION STREET AND TURN LEFT TO BEACON FIELD ENTER TO
12.7	FROM NEWCAS	OLKRUST ENTER VOLKRUST WITH LAINGSNEK STRE		KIRKLAND STREET AND TURN LEFT TO 31 ALLEN STREET AND JOIN FOORT ENTER WITH SCHEDING STREET INTO APPROVED TAXI
12.8	FROM NEWCAS ENTER TO VOL TO MARGEZON SCHWEPING ST	KRUST WITH LAINGSNEK TO AMEEFOORT N11 ENTEF I ENTER WITH R39 TURN RIGHT TO R17, TURN RIGHT	WITH SCHEPIN TO R39 TO BET	O R34 KIRKLAND STREET AND TURN LEFT TO 31 ALLEN STREET NG STREET, TURN LEFT TO SYBRANDS VAN NIE KERK STREET R39 'HAL TURN LEFT N17 ERMELO ROAD ENTER TO BETHAL IT TO CLER STREET TO APPROVED TAXI RANK TO BETHAL AND
12.9	FROM NEWCAS ROAD R34 TO N	IEMEL TURN RIGHT WITH EELIFEES STREET TO APPP		STREET TURN LEFT TO31 ALLEN STREET AND TURN LEFT TO SDORP TAXI RANK AND RETURN USING THE SAME ROUTE.
12.10	FROM MADADE PASS MAGISTR STATION KARB	ATE OFFICE PROCEED TO TURN RIGHT AT INGAGANI	E RIVER PROCE	SECTION 5 AND SECTION 2 TURN RIGHT TO MAJUBA COLLEGE EED TO MATUKUZA ROBOT PROCEED STRAIGHT TO RAILWAY I STREET TO NEWCASTLE LEFT R34 RIGHT R103 RIGHT N3 RIGHT
12.11	FROM NEWCAS	DAD VOLKRUST ENTER TO VOLKRUST WITH LAINGNE	K STREET, TUP	KIRKLAND STREET AND TURN LEFT TO 31 ALLEN STREET, TURN N LEFT TO SAREL CILLIERS STREET AND TURN RIGHT INTO URN RIGHT TO LAINGSNEK STREET RETURNING USING THE SAME
12.12	FROM NEWCAS TO JOIN ROAD STREET ROAD	N11 TO VOLKRUST TO ENTER VOLKRUST WITH LAING	SNEK STREET	4 KIRKLAND STREET AND TURN LEFT 31 ALLEN STREET AND TURN AND TURN LEFT TO JOUBERT AND TURN RIGHT TO DANPIENAAR / STREET ENTER TO APPROVED STRANDERTON TAXI RANK EXIT



# transport

Department: Transport **Province of KwaZulu-Natal** 

## GAZETTE LGKZNG49-2023-MAR

**REGION: ALL** 

12.13 2100F58203DW10057647 - NEWCASTLE TO SECUNDA

		FROM NEWCASTLE TAXI RANK EXIT WITH VOLTREK STREET AND TURN LEFT TO R34 KIRKLAND STREET AND TURN LEFT TO 31 ALLEN STREET AND TURN LEFT TO JOIN N11 ROAD TO VOLKRUST ENTER TO VOLKRUST WITH LAINGSNEK STREET AND TURN LEFT TO JOUBERT STREET AND TURN RIGHT TO DANPIENAAR STREET ROAD R33 ENTER TO STANDERTON WITH BOTHA STREET AND TURN RIGHT TO LOMBATH STREET AND TO BOUMANN STREET RSO AND TURN RIGHT TO ROAD R546 AND TURN HIGHT TO A LUTHUL STREET AND TURN LEFT TO SEOKODIBENG ENTER TO APPROVED SECUNDA TAXI RANK WITH PAUL KRUGER STREET EXIT WITH ETTINNE ROSSEAU RETURNING THE SAME ROUTE.
12	2.14	2202BQ8203FF10189337 - NEWCASTLE TO WITBANK
		FROM NEWCASTLE TAXI RANK EXIT WITH VOLTREKKER STREET AND TURN LEFT TO 34 KIRKLAND STREET AND TURN LEFT INTO 31 ALLENSTREET ENTER VOLKRUST WITH LAINGSNEK STREET TO AMESFOORT N11 ENTER WITH SCHEOING STREET TURN LEFT TO SYBRAND VAN NIE KERK STREET R39 TO MARGEZON ENTER WITH R39 TURN RIGHT TO R17 TURN LEFT TO R39 TO BETHAL ENTER WITH R545.

		<b>transport</b> Department: Transport Province of KwaZulu-Natal		GAZETTE LGKZNG49-2023-MAR REGION: ALL
1)	Application Nur	nber: APP0152023	2)	Gazette Number: LGKZNG49-2023-MAR
- /	Applicant: SJ M ID NO. 64010756 Association: TH		4)	Applicant Address: PO BOX 323 HARDING KWA ZULU NATAL
	Existing Licence ID NO. NOT APF	e Holder: NOT APPLICABLE PLICABLE	6)	4680 Existing Licence Holder Address: NOT APPLICABLE
7)	Type of applicat	tion: NEW OPERATING LICENCE	8)	Operating Licence Number: NOTAVAILABLE
1	Vehicle Type: M	IINIBUS	10)	1 X 15 (SEATED) + 0 (STANDING)
11)	Region: UGU-O	GWINI		
12.1	22026D22026D0	0052007 - HARDING TAXI RANK TO IZINGOLWENI.		
	STREET UNTIL	YOU APPROACH THE LIVINGSTONE / HAWKINS STREET INT	ERSECTI	EACHING THE INTERSECTION YOU TURN LEFT INTO LIVINGSTONE ON; TURN RIGHT INTO HAWKINS STREET LEADING TO N2. TO THE RIGHT INTO APPROVED TAXI RANK IN IZINGOLWENI.
12.2	22026D22026D0	0052010 - HARDING TAXI RANK TO EGUGWINI.		
	STREET UNTIL / PROCEED ALON	APPROACHING THE LIVINGSTONE / HAWKINS STREET INTE	RSECTIO	E LEFT TO UMZIMKULU ROAD AND PROCEED INTO APPROVED
12.3	22026D22026D0	0052011 - HARDING TO KWA-JALI		
	STREET UNTIL A	APPROACHING THE LIVINGSTONE / HAWKINS STREET INTE	RSECTIO	CHING THE INTERSECTION, TURN LEFT INTO LIVINGSTONE N; AND TURN RIGHT INTO HAWKINS STREET LEADING TO N2. EFT (WEZA ROAD), PROCEED AGAIN INTO APPROVED TAXI RANK N REVERSE.
12.4	FROM APPROVE STREET UNTIL A ALONG N2 AND	APPROACHING THE LIVINGSTONE / HAWKINS STREET INTE	RSECTIO	CHING THE INTERSECTION, YOU TURN LEFT INTO LIVINGSTONE N; TURN RIGHT INTO HAWKINS STREET LEADING TO N2. PROCEED WEZI (WEZA ROAD). OFFLOAD, LOAD AND RETURN ALONG THE
12.5	22026D22026D0	0052014 - HARDING TAXI RANK TO KWA MBOTHO.		
	STREET UNTIL /	APPROACHING THE LIVINGSTONE / HAWKINS STREET INTE TURN RIGHT (EAST), PROCEED INTO APPROVED TAXI RAN	RSECTIO	CHING THE INTERSECTION TURN LEFT INTO LIVINGSTONE N, TURN RIGHT INTO HAWKINS STREET LEADING TO N2. PROCEED MBOTHO. OFFLOAD, LOAD AND RETURN ALONG THE FORWARD
12.6	22026D22026D0	0052015 - HARDING TO SANTOMBE		
	STREET UNTIL /	APPROACHING LIVINGSTONE / HAWKINS STREET INTERSE TURN RIGHT (EAST), PROCEED INTO APPROVED TAXI RAN	CTION, TU	CHING THE INTERSECTION, TURN LEFT INTO LIVINGSTONE JRN RIGHT INTO HAWKINS STREET LEADING TO N2. PROCEED TOMBE. OFFLOAD, LOAD AND RETURN ALONG THE FORWARD
12.7	22026D22026D0	0052016 - HARDING TAXI RANK TO NYUSWA.		
	STREET UNTIL Y	YOU APPROACH THE LIVINGSTONE / HAWKINS STREET INT	ERSECTI	CHING THE INTERSECTION, YOU TURN LEFT INTO LIVINGSTONE ON; TURN RIGHT INTO HAWKINS STREET LEADING TO N2. INK IN NYUSWA. OFFLOAD, LOAD AND RETURN ALONG THE
12.8	22026D22026D0	0052018 - HARDING TO NGUNJINI		
	STREET UNTIL	YOU APPROACH THE LIVINGSTONE / HAWKINS STREET INT	ERSECTI THE RIG	HT AT SINGISI ROAD AND PROCEED INTO APPROVED TAXI RANK
12.9	22026D22026D0	0052019 - HARDING TO KWA-GQIGQA		
	UNTIL APPROAD		ON, TURN	
12.10	22026D22026D0	0052020 - HARDING TO KWAMACHI		
	LEFT INTO LIVIN ROAD UNTIL YO	IGSTONE STREET UNTIL YOU APPROACH THE LIVINGSTON	IE / HAWk	G THE LIVINGSTONE / FIELD STREET INTERSECTION, YOU TURN KINS STREET YOU TURN TO THE LEFT AND PROCEED WITH BIZANA D APPROVED TAXI RANK. OFFLOAD, LOAD AND RETURN ALONG
12.11	22026D22067A1	0052006 - HARDING TO PORT SHEPSTONE		
	UNTIL APPROAC ALONG N2, TUR	CHING THE LIVINGSTONE / HAWKINS STREET INTERSECTION	DN, AND T	IG THE INTERSECTION, TURN LEFT INTO LIVINGSTONE STREET URN RIGHT INTO HAWKINS STREET LEADING TO N2. PROCEED N PORT SHEPSTONE. OFFLOAD, LOAD AND RETURN ALONG THE

		transport     Department:     Transport		GAZETTE LGKZNG49-2023-MAR REGION: ALL
	ANNALMER SANS	Province of KwaZulu-Natal		
1) 3)	Applicant: SW N ID NO. 80010188		2) 4)	Gazette Number: LGKZNG49-2023-MAR Applicant Address: P.O BOX 323 HARDING 4680
5)	Existing Licence ID NO. NOT APP	• Holder: NOT APPLICABLE LICABLE	6)	Existing Licence Holder Address: NOT APPLICABLE
7) 9) 11)	Type of applicat Vehicle Type: M Region: UGU-O0		8) 10)	<b>Operating Licence Number:</b> NOTAVAILABLE 1 X 15 (SEATED) + 0 (STANDING)
12.1	FROM APPROVE STREET UNTIL Y PROCEED ALON	OU APPROACH THE LIVINGSTONE / HAWKINS STREE	T INTERSECT	REACHING THE INTERSECTION YOU TURN LEFT INTO LIVINGSTONE ION; TURN RIGHT INTO HAWKINS STREET LEADING TO N2. TO THE RIGHT INTO APPROVED TAXI RANK IN IZINGOLWENI.
12.2	22026D22026D00 FROM APPROVE STREET UNTIL A PROCEED ALON	052010 - HARDING TAXI RANK TO EGUGWINI. D TAXI RANK IN HARDING TURN LEFT TO FIELD STRE PROACHING THE LIVINGSTONE / HAWKINS STREET	ET UPON REA	ACHING THE INTERSECTION, TURN LEFT INTO LIVINGSTONE IN; TURN RIGHT INTO HAWKINS STREET LEADING TO N2. E LEFT TO UMZIMKULU ROAD AND PROCEED INTO APPROVED ITE IN REVERSE.
12.3	FROM APPROVE STREET UNTIL A PROCEED ALON	PPROACHING THE LIVINGSTONE / HAWKINS STREET	INTERSECTION	ACHING THE INTERSECTION, TURN LEFT INTO LIVINGSTONE DN; AND TURN RIGHT INTO HAWKINS STREET LEADING TO N2. EFT (WEZA ROAD), PROCEED AGAIN INTO APPROVED TAXI RANK N REVERSE.
12.4	FROM APPROVE STREET UNTIL A ALONG N2 AND FORWARD ROU	PPROACHING THE LIVINGSTONE / HAWKINS STREET FURN LEFT (WEST) PROCEEDS INTO APPROVED TAX TE IN REVERSE.	INTERSECTIO	ACHING THE INTERSECTION, YOU TURN LEFT INTO LIVINGSTONE DN; TURN RIGHT INTO HAWKINS STREET LEADING TO N2. PROCEED WEZI (WEZA ROAD). OFFLOAD, LOAD AND RETURN ALONG THE
12.5	FROM APPROVE	.PPROACHING THE LIVINGSTONE / HAWKINS STREET FURN RIGHT (EAST), PROCEED INTO APPROVED TAXI	INTERSECTIO	ACHING THE INTERSECTION TURN LEFT INTO LIVINGSTONE DN, TURN RIGHT INTO HAWKINS STREET LEADING TO N2. PROCEED AMBOTHO. OFFLOAD, LOAD AND RETURN ALONG THE FORWARD
12.6	FROM APPROVE	.PPROACHING LIVINGSTONE / HAWKINS STREET INTE FURN RIGHT (EAST), PROCEED INTO APPROVED TAXI	RSECTION, T	ACHING THE INTERSECTION, TURN LEFT INTO LIVINGSTONE URN RIGHT INTO HAWKINS STREET LEADING TO N2. PROCEED ITOMBE. OFFLOAD, LOAD AND RETURN ALONG THE FORWARD
12.7	FROM APPROVE STREET UNTIL Y	OU APPROACH THE LIVINGSTONE / HAWKINS STREE G N2 AND TURN RIGHT (EAST), PROCEED INTO APPR	T INTERSECT	ACHING THE INTERSECTION, YOU TURN LEFT INTO LIVINGSTONE ION; TURN RIGHT INTO HAWKINS STREET LEADING TO N2. NNK IN NYUSWA. OFFLOAD, LOAD AND RETURN ALONG THE
12.8	22026D22026D00 FROM APPROVE STREET UNTIL Y PROCEED ALON	052018 - HARDING TO NGUNJINI D TAXI RANK IN HARDING TURN LEFT TO FIELD STRE OU APPROACH THE LIVINGSTONE / HAWKINS STREE	T INTERSECT	ACHING THE INTERSECTION, YOU TURN LEFT INTO LIVINGSTONE ION; TURN RIGHT INTO HAWKINS STREET LEADING TO N2. IHT AT SINGISI ROAD AND PROCEED INTO APPROVED TAXI RANK ERSE.
12.9	22026D22026D00 FROM APPROVE UNTIL APPROAC STREET TURN I	052019 - HARDING TO KWA-GQIGQA D TAXI RANK IN HARDING TURN LEFT TO FIELD STRE HING THE LIVINGSTONE / HAWKINS STREET INTERSE	ET UPON REA ECTION, TURN I TURN TO TH	ACHING THE INTERSECTION, LEFT INTO LIVINGSTONE STREET I RIGHT INTO HAWKINS STREET LEADING TO N2. AT HAWKINS E LEFT TO KWA-GQIGQA ROAD P327 AND PROCEED INTO
12.10	22026D22026D00 FROM APPROVE LEFT INTO LIVIN ROAD UNTIL YO	052020 - HARDING TO KWAMACHI D TAXI RANK IN HARDING TURN TO FIELD STREET UF GSTONE STREET UNTIL YOU APPROACH THE LIVING	PON REACHIN STONE / HAWI	G THE LIVINGSTONE / FIELD STREET INTERSECTION, YOU TURN KINS STREET YOU TURN TO THE LEFT AND PROCEED WITH BIZANA O APPROVED TAXI RANK. OFFLOAD, LOAD AND RETURN ALONG
12.11	22026D7204W61 FROM APPROVE AND JOIN ALEXA	0052027 - HARDING TO WELKOM ID TAXI RANK IN HARDING PROCEED ALONG HAWKIN INDRA ROAD INTO COMMERCIAL STREET IN PIETERM LEHEM, SENEKAL, WINBURG, JOIN R73 TO VIRGINIA I	IARITZBURG,	O N2, JOIN R56, PASS UMZIMKHULU, RICHMOND, THORNVILLE, JOIN N3 AND PASS HOWICK, MOOI RIVER, HARRISMITH, JOIN N5 I TAXI RANK. OFFLOAD, LOAD AND RETURN ALONG THE FORWARD

×.		transport		0 A 7 F T F
2		<b>transport</b> Department:		GAZETTE
		Transport		LGKZNG49-2023-MAR
	ALLANKUR SUIT	Province of KwaZulu-Natal		REGION: ALL
1)	Application Nu	nber: APP0152030	2)	Gazette Number: LGKZNG49-2023-MAR
3)	Applicant: SW I ID NO. 8001018		4)	Applicant Address: P.O BOX 323
		HUTHUKANI TAXI ASSOCIATION (HARDING)		HARDING 4680
5)	Existing Licence ID NO. NOT API	e Holder: NOT APPLICABLE PLICABLE	6)	Existing Licence Holder Address: NOT APPLICABLE
7)	Type of applica	tion: NEW OPERATING LICENCE	8)	Operating Licence Number: NOTAVAILABLE
9)	Vehicle Type: N	IINIBUS	10)	1 X 15 (SEATED) + 0 (STANDING)
11)	Region: UGU-O	GWINI		
12.1	22026D22026D0	0052007 - HARDING TAXI RANK TO IZINGOLWENI.		
	STREET UNTIL PROCEED ALOI	YOU APPROACH THE LIVINGSTONE / HAWKINS STREET	INTERSECT	REACHING THE INTERSECTION YOU TURN LEFT INTO LIVINGSTONE ION; TURN RIGHT INTO HAWKINS STREET LEADING TO N2. TO THE RIGHT INTO APPROVED TAXI RANK IN IZINGOLWENI.
12.2	22026D22026D0	0052010 - HARDING TAXI RANK TO EGUGWINI.		
	STREET UNTIL	APPROACHING THE LIVINGSTONE / HAWKINS STREET I	INTERSECTIC TURN TO TH	ACHING THE INTERSECTION, TURN LEFT INTO LIVINGSTONE NI; TURN RIGHT INTO HAWKINS STREET LEADING TO N2. E LEFT TO UMZIMKULU ROAD AND PROCEED INTO APPROVED JTE IN REVERSE.
12.3	22026D22026D0	0052011 - HARDING TO KWA-JALI		
	STREET UNTIL	APPROACHING THE LIVINGSTONE / HAWKINS STREET I	INTERSECTIC	ACHING THE INTERSECTION, TURN LEFT INTO LIVINGSTONE N; AND TURN RIGHT INTO HAWKINS STREET LEADING TO N2. LEFT (WEZA ROAD), PROCEED AGAIN INTO APPROVED TAXI RANK N REVERSE.
12.4	FROM APPROV STREET UNTIL ALONG N2 AND	APPROACHING THE LIVINGSTONE / HAWKINS STREET I	INTERSECTIC	ACHING THE INTERSECTION, YOU TURN LEFT INTO LIVINGSTONE DN; TURN RIGHT INTO HAWKINS STREET LEADING TO N2. PROCEED WEZI (WEZA ROAD). OFFLOAD, LOAD AND RETURN ALONG THE
12.5	22026D22026D0	0052013 - HARDING TAXI RANK TO WEZA SAWMILL.		
	STREET UNTIL	YOU APPROACH THE LIVINGSTONE / HAWKINS STREET NG N2 AND TURN LEFT (WEZA ROAD) INTO APPROVED	<b>INTERSECT</b>	ACHING THE INTERSECTION, TURN LEFT INTO LIVINGSTONE ION; TURN RIGHT INTO HAWKINS STREET LEADING TO N2. I SAWMILL. OFFLOAD, LOAD AND RETURN ALONG THE FORWARD
12.6	22026D22026D0	0052014 - HARDING TAXI RANK TO KWA MBOTHO.		
	STREET UNTIL	APPROACHING THE LIVINGSTONE / HAWKINS STREET I TURN RIGHT (EAST), PROCEED INTO APPROVED TAXI	INTERSECTIO	ACHING THE INTERSECTION TURN LEFT INTO LIVINGSTONE NI, TURN RIGHT INTO HAWKINS STREET LEADING TO N2. PROCEED AMBOTHO. OFFLOAD, LOAD AND RETURN ALONG THE FORWARD
12.7	22026D22026D0	0052015 - HARDING TO SANTOMBE		
	STREET UNTIL	APPROACHING LIVINGSTONE / HAWKINS STREET INTEI TURN RIGHT (EAST), PROCEED INTO APPROVED TAXI	RSECTION, T	ACHING THE INTERSECTION, TURN LEFT INTO LIVINGSTONE URN RIGHT INTO HAWKINS STREET LEADING TO N2. PROCEED ITOMBE. OFFLOAD, LOAD AND RETURN ALONG THE FORWARD
12.8	22026D22026D0	0052016 - HARDING TAXI RANK TO NYUSWA.		
	STREET UNTIL PROCEED ALOI	YOU APPROACH THE LIVINGSTONE / HAWKINS STREET	<b>INTERSECT</b>	ACHING THE INTERSECTION, YOU TURN LEFT INTO LIVINGSTONE ION; TURN RIGHT INTO HAWKINS STREET LEADING TO N2. ANK IN NYUSWA. OFFLOAD, LOAD AND RETURN ALONG THE
12.9	22026D22026D0	0052017 - HARDING TO RIETVLEI		
	STREET UNTIL ALONG N2 AND	APPROACHING THE LIVINGSTONE/HAWKINS STREET IN	NTERSECTION ANUBER) AND	ACHING THE INTERSECTION, TURN LEFT INTO LIVINGSTONE V; TURN RIGHT INTO HAWKINS STREET LEADING TO N2. PROCEED D TURN RIGHT AND PROCEED INTO APPROVED TAXI RANK IN SE.
12.10	22026D22026D0	0052018 - HARDING TO NGUNJINI		
	STREET UNTIL PROCEED ALOI	YOU APPROACH THE LIVINGSTONE / HAWKINS STREET	INTERSECT	ACHING THE INTERSECTION, YOU TURN LEFT INTO LIVINGSTONE ION; TURN RIGHT INTO HAWKINS STREET LEADING TO N2. HIT AT SINGISI ROAD AND PROCEED INTO APPROVED TAXI RANK 'ERSE.
12.11	22026D22026D0	0052019 - HARDING TO KWA-GQIGQA		
	UNTIL APPROA STREET TURN	CHING THE LIVINGSTONE / HAWKINS STREET INTERSE	CTION, TURN TURN TO TH	ACHING THE INTERSECTION, LEFT INTO LIVINGSTONE STREET I RIGHT INTO HAWKINS STREET LEADING TO N2. AT HAWKINS E LEFT TO KWA-GQIGQA ROAD P327 AND PROCEED INTO TE IN REVERSE.



#### **GAZETTE** LGKZNG49-2023-MAR REGION: ALL

12.12 22026D22026D00052020 - HARDING TO KWAMACHI

FROM APPROVED TAXI RANK IN HARDING TURN TO FIELD STREET UPON REACHING THE LIVINGSTONE / FIELD STREET INTERSECTION, YOU TURN LEFT INTO LIVINGSTONE STREET UNTIL YOU APPROACH THE LIVINGSTONE / HAWKINS STREET YOU TURN TO THE LEFT AND PROCEED WITH BIZANA ROAD UNTIL YOU TURN TO THE LEFT TO KWAMACHI ROAD P58 AND PROCEED INTO APPROVED TAXI RANK. OFFLOAD, LOAD AND RETURN ALONG THE FORWARD ROUTE IN REVERSE.

		Cransport Department: Transport Province of KwaZulu-Natal		<b>GAZETTE</b> LGKZNG49-2023-MAR REGION: ALL
1)	Application Numb	er: APP0152036	2)	Gazette Number: LGKZNG49-2023-MAR
3)	Applicant: PA NTC ID NO. 5312135505 Association: BERC		4)	Applicant Address: P O BOX 3599 LADYSMITH KWAZULU-NATAL
5)	Existing Licence H ID NO. NOT APPLI	Iolder: NOT APPLICABLE CABLE	6)	3370 Existing Licence Holder Address: NOT APPLICABLE
7)	Type of application	n: NEW OPERATING LICENCE	8)	Operating Licence Number: NOTAVAILABLE
9)	Vehicle Type: MIN	BUS	10)	1 X 15 (SEATED) + 0 (STANDING)
11)	Region: UTHUKEL	A		
12.1	FROM GREENPOIN	7624 - GREENPOINT - BERGVILLE IT TAXI RANK, STRAIGHT WITH D282, TURN RI TURN LEFT TO BERGVILLE TAXI RANK AND R		LEFT TO KINGSWAY, TURN RIGHT TO TATHAM ROAD, TURN LEFT ME ROUTE.

	<b>transport</b> Department: Transport Province of KwaZulu-Natal		<b>GAZETTE</b> LGKZNG49-2023-MAR REGION: ALL
1)	Application Number: APP0152054	2)	Gazette Number: LGKZNG49-2023-MAR
3)	Applicant: RM BIYELA ID NO. 8403206145086 Association: AVOCA-HILLS DUFFS ROAD TAXI ASSOCIATIO	<b>4)</b> DN	Applicant Address: 507 WHINSTONE GROVE AVOCA HILLS DURBAN
5)	Existing Licence Holder: NOT APPLICABLE ID NO. NOT APPLICABLE	6)	4051 Existing Licence Holder Address: NOT APPLICABLE
7)	Type of application: NEW OPERATING LICENCE	8)	Operating Licence Number: LGKZN1403000871
9)	Vehicle Type: MINIBUS	10)	1 X 15 (SEATED) + 0 (STANDING)
11)	Region: GREATER NORTH		
12.1	2206LS2206LS00054138 - AVOCA HILLS TO PHOENIX FROM AVOCA HILLS QUARRY HEIGHTS DR. LEFT QUEEN NANDI I LEFT INTO PHOENIX HIGHWAY, RIGHT INTO PARTHETON STREE RETURN. 2206LS2206LS00054140 - AVOCA HILLS TO POINT ROAD		
		N LEFT TO ARGYLE	JRN AROUND QUARRY HEIGHTS TURN RIGHT TO QUEEN NANDI DR. ROAD TURN RIGHT TO BRICKHILL ROAD JOIN POINT ROAD TURN LEFT INTO GREY STREET AND PROCEED TO THE RANK AND
12.3		RY HEIGHTS DR TU NANDI DR. TURN RI INTO VICTORIA ST	JRN GHT TO NORTH COAST ROAD, JOIN UMGENI ROAD JOIN SOLDIERS REET, LEFT INTO FIELD STREET, INTO ALBERT STREET, LEFT INTO
12.4	2206LS2206LS00054142 - AVOCA HILLS TO CITY MARKET VIA DUF FROM QUARRY HEIGHTS DR LEFT QUEEN NANDI DRIVE RIGHT J TURN RIGHT P577 RIGHT M25/ KWAMASHU HIGHWAY JOIN NORT STREET TURN RIGHT TO WARWICK AVENUE, CENTENARY ROAD RANK. RETURN ROUTE: FROM GREY STREET TAXI RANK INTO LEPOLD STREET AND PRO	IOIN AVOCA HILLS I TH COAST ROAD JC D, RIGHT CARLISE S	DR IN UMGENI ROAD JOIN SOLDIERS WAY TURN RIGHT TO LEOPOLD TREET, RIGHT INTO GREY STREET AND PROCEED TO THE TAXI

		<b>transport</b> Department: Transport Province of KwaZulu-Natal		GAZETTE LGKZNG49-2023-MAR REGION: ALL
1)	Application Nun	nber: APP0152056	2)	Gazette Number: LGKZNG49-2023-MAR
3)	Applicant: KN Z ID NO. 98100657 Association: KL		4)	Applicant Address: P.O BOX 1056 LADYSMITH 3370
5)	Existing Licence ID NO. 60112558	Holder: ZM MBONANI 177087	6)	Existing Licence Holder Address: PO BOX 1429 LADYSMITH 3370
7)	Type of applicat	ion: NORMAL TRANSFER	8)	Operating Licence Number: LGKZN0303000468
9)	Vehicle Type: M	INIBUS	10)	1 X 14 (SEATED) + 7 (STANDING)
11)	Region: UTHUK	ELA		
12.1	A INBOUND: FRO INTO HELPMEKA ROAD,TURN LEF LEFT INTO CRAV	VAR ROAD LOAD AND OFFLOAD INTO DANSKRAAL T INTO THOMPSON ROAD INTO ILLING ROAD LOAI VSHAW ROAD INTO LYEEL STREET, TURNRIGHT IN N STREET OFFLOAD ALONG MURCHISON TURN LI	G SHAKA STREET LOAD AND OFFLO D AND OFFLOAD A TO LYELL STREET	TE ONE TURN INTO P325 LOAD AND OFFLOAD,ALONG P325 TURN LEFT AD,ALONG HELPMEKAAR ROAD TURN LEFT INTO NEWCASTLE ALONG ILLING ROAD TURN RIGHT INTO ALFRED STREET TURN TAXI RANK.OR PROCEED ALONG ALFRED STREET,TURN LEFT REET TURN LEFT INTO LYELL STREET AND TURN RIGHT INTO
	CRASHSHAW RO		ROAD ALONG NE	TURN RIGHT INTO LYELL STREET ALONG LYEEL STREET INTO WCASTLE ROAD TURN RIGHT INTO HELPMEKAAR ROAD ALONG INTO SHAKA STREET IN EZAKHENI TAXI RANK
	ROUTE TWO A. INBOUND : FF INDUSTRIAL ARI		A ROAD ALONG S	TIMELA ROAD TURN LEFT INTO P333 TURN LEFT INTO EZAKHENI
	B. OUTBOUND:U	SE THE SAME ROUTE AS PER FORWARD ROUTE.		

		transport Department: Transport Province of KwaZulu-Natal		GAZETTE LGKZNG49-2023-MAR REGION: ALL
	Street Street			
1) 3)	Applicant: J M E ID NO. 81092556		2) 4)	Gazette Number: LGKZNG49-2023-MAR Applicant Address: HOUSE NO:D5879 SECTION 4 MADADENI 2951
5)	Existing Licence ID NO. NOT APP	Beholder: NOT APPLICABLE LICABLE	6)	Existing Licence Holder Address: NOT APPLICABLE
7) 9) 11)	Type of applicat Vehicle Type: M Region: AMAJU		8) 10)	<b>Operating Licence Number</b> : NOTAVAILABLE 1 X 15 (SEATED) + 0 (STANDING)
12.1	2100F521004P10	057664 - NEWCASTLE TO DUNDEE.		
	STREET, TURN STRAIGHT VIA H SAME ROUTE TO	RIGHT ENTER ALLEN STREET, PROCEED TURN LEFT IUTTERNSPRUT TURN LEFT TO DUNDEE ENTER LANI ) NEWCASTLE.	TO N11 PROCE	ENTER VOORTREKKER STREET TURN LEFT TO KIRKLAND ED STRAIGHT TURN LEFT TO R621 VIA NDH ENTER PROCEED TURN LEFT ENTER DUNDEE APPROVED TAXI RANK RETURN WITH
12.2	FROM MADADE VOORTREKKER LEFT INTO N111 INTERSECTION BP GARAGE ON STRAIGHT VIA M	ROAD PROCEED STRAIGHT TURN RIGHT TO P483 RO ENTER R34 ROAD PROCEED STRAIGHT TURN LEFT A ROAD TO VRYHEID, TURN RIGHT AT CROSS ROADS	IGHT AT ALLEN AD VIA BLAAUE AT BLOODRIVEF BEFORE ENTEF EA PROCEED S	STREET PROCEED STRAIGHT VIA ARBOR PARK SUBURB, TURN OSCH OSIZWENI TO UTRECHT, TURN RIGHT AT UTRECHT ROAD & ENTER R33 ROAD AND R34 PROCEED STRAIGHT VIA STILWATER 3ING VRYHEID PROCEED ON R34 ROAD VIA VRYHEID PROCEED TRAIGHT ON R34 ENTER EMPANGENI MAIN ROAD TURN RIGHT AT
12.3	FROM NEWCAS TURN RIGHT EN	1057627 - NEWCASTLE TO LADYSMITH. TLE APPROVED TAXI RANK PROCEED ACROSS TERN TER ALLEN STREET, TURN RIGHT TO N11 JOIN CRAV ROUTE TO NEWCASTLE.	NINUS STREET I WCHAW STREE	ENTER VOORTREKKER STREET TURN LEFT AT KIRKLAND STREET, I, TURN LEFT ENTER LADYSMITH APPROVED TAXI RANK RETURN
12.4	FROM NEWCAS TURN RIGHT TO	N11, TURN LEFT TO HELPMEKKAR, TURN TO PETER	IS ROAD, TURN	LEFT TO KIRKLAND STREET, TURN RIGHT ENTER ALLEN STREET, RIGHT TO COLENSE ROAD, TURN LEFT TO R103, ENTER RT TAXI RANK. RETURN WITH THE SAME ROUTE TO NEWCASTLE.
12.5	FROM NEWCAS STREET, TURN INDUSTRIAL, TU	RIGHT ENTER ALLEN STREET, TURN LEFT TO N11, TU	JRN LEFT TO HE	ENTER VOORTREKKER STREET, TURN LEFT TO KIRKLAND ELPMEKKAR ROAD, TURN RIGHT TO PETERS ROAD THROUGH HURCH STREET, TURN LEFT TO EAST STREET ENTER IEWCASTLE.
12.6	MADADENI TO S FROM MADADEI UTRECHT, TURI RIVER ENTER R STRAIGHT VIA E ENTER R618 RC	I RIGHT AT UTRECHT ROAD INTERSECTION ENTER F 33 AND R34 TO VRYHEID PROCEED STRAIGHT AT CF HEKUZULU TOWNSHIP ENTER R69 ROAD LOUWSBUI	R34 ROAD PROC ROSS ROADS BE RG, PROCEED S	LEFT ROAD INTERSECTION ENTER P483 ROAD, VIA OSIZWENI TO EED STRAIGHT VIA NHLAZADELO SCHOOL, TURN LEFT AT BLOOD FORE REACHING VRYHEID ON REACHING R34 ROAD PROCEED STRAIGHT VIA DRIEFONTEIN, VIA CORONATION, TURN RIGHT DWN PROCEED STRAIGHT ENTER NONGOMA TAXI RANK, RETURN
12.7	FROM APPROVE KIRKLAND STRE RIGHT INTO P48	ET, TURN RIGHT AT ALLEN STREET PROCEED STRA 3 ROAD VIA OSIZWENI ROAD TO UTRECHT, TURN RIG R CROSSROAD PROCEED ACROSS R33 ROAD ENTEF	IGHT, VIA ARBC GHT AT UTRECI	NUS STREET INTO VOORTREKKER STREET, TURN LEFT AT R PARK SUBURB, TURN LEFT ENTER N11 ROAD THEN TURN HT ROAD INTERSECTION ENTER R34 ROAD. PROCEED STRAIGHT NQUTHU APPROVED TAXI RANK DESTINATION, RETURN SAME
12.8	FROM APPROVE KIRKLAND STRE INTO P483 ROAL BLOOD RIVER P	ET, TURN RIGHT AT ALLEN STREET PROCEED STRA VIA OSIZWENI TO UTRECHT, TURN RIGHT AT UTRE	IGHT, VIA ARBC CHT ROAD INTE ROAD TO NQUT	NUS STREET INTO VOORTREKKER STREET, TURN LEFT AT IR PARK SUBURB. TURN LEFT ENTER N11 ROAD, TURN RIGHT IRSECTION ENTER ROAD R34 ROAD. PROCEED STRAIGHT AT HU, TURN LEFT AT KWAGRACE SHOPPING CENTRE PROCEED TURN SAME ROUTE TO NEWCASTLE.
12.9	FROM NEWCAS ACROSS TERMI PROCEED STRA TURN LEFT AT (	NUS STREET, INTO VOORTREKKER STREET, TURN LI IGHT VIA ARBOR PARK SUBURBS, TURN LEFT ENTEF	EFT AT KIRKLAN R N11 ROAD PR URN THE SAME	M NEWCASTLE TAXI RANK IN NEWCASTLE PROCEED STRAIGHT JD STREET, TURN RIGHT AT ALLAN STREET (MAIN STREET) OCEED STRAIGHT, TURN RIGHT INTO P483 PROCEED STRAIGHT ROAD TO CAVERN ROBOT, TURN LEFT AT ROBOT, ENTER P483 N ENTER R34 ROAD PROCEED.
12.10	FROM NEWCAS (MAIN STREET) OSIZWENI, UTR INTERSECTION PROCEED ON R	PROCEED STRAIGHT TO ARBOR PARK SUBURB TURI ECHT TURN RIGHT AT UTRECHT ROAD INTERSECTIO ENTER R33 AND R34 PROCEED STRAIGHT TO STILW.	N LEFT ENTER I DN ENTER R34 F ATER BP GARA OUWSBURG TU	URN LEFT AT KIRKLAND STREET TURN RIGHT AT ALLEN STREET N11 ROAD, PROCEED STRAIGHT TURN RIGHT INTO R483 TO IOAD PROCEED STRAIGHT TURN LEFT AT BLOODRIVER ROAD GE TURN RIGHT AT CROSS ROAD BEFORE REACHING VRYHEID INN LEFT AT ROAD INTERSECTION ENTER R66 ROAD TO MAGUDU, FURN SAME ROUTE TO NEWCASTLE.
12.11	FROM NEWCAS			KLAND STREET AND TURN LEFT TO 31 ALLEN STREET AND TURN CHT INTO APPROVED TAXI RANK AND RETURN BACK USING THE
	SAME ROUTE.			

		transport		GAZETTE
200		Department:		
		Transport		LGKZNG49-2023-MAR
	And And And	Province of KwaZulu-Natal		REGION: ALL
12.12	FROM NEWCAS KIRKLAND STRI STRAIGHT, TUR STRAIGHT, TUR PROCEED STR/ TAXI RANK. RET	EET, TURN RIGHT AT ALLEN STREET PR IN RIGHT INTO P483 VIA OSIZWENI TO U IN LEFT AT BLOOD RIVER ENTER R33 R0 AIGHT ENTER R33 R0AD TO PAULPIETE FURN SAME ROUTE TO NEWCASTLE.	CROSS TERMINUS STREET INTO VOORTREKK OCEED STRAIGHT VIA ARBOR PARK SUBURB, TRECHT, TURN RIGHT AT UTRECHT ROAD INT JAD AND R34 PROCEED STRAIGHT TO VRYHEI RSBURG TURN RIGHT AT KRUGER STREET PR	ERSECTION ENTER R34 ROAD PROCEED
12.13	FROM ZENZELE FOR DEAF, TUR POLICE STATIO TOWNSHIP. AT AT ROBOT, PRC OFFICE, VIA KH MADADENI POL PROCEED STR/ TEXTILE INDUS PROCEED TURI KHUZANI SHOP POLICE STATIO	IN LEFT CLINIC NO.5, SECTION5, VIA NT N, TURN RIGHT TO INGAGANE INTERSE KEWAY MOTORS (MATUKUSA) ROBOT T DCEED. TURN LEFT AT CLINIC 3 SECTIO UZANI SHOPPING CENTER, LEFT AT BP ICE STATION ROBOT, PROCEED STRAIG AIGHT, TURN AT KEWAY MOTORS INTO TRIES OFFLOAD AND LOAD ALL AROUN N LEFT AT CLINIC 3 SECTION 3 VIA KWA PING CENTER, LEFT AT BP GARAGE VIA N ROBOT, PROCEED TO NEWCASTLE O	IADADENI HOSPITÁL, TURN LEFT AT THOKOZA DBEKO L. P. SCHOOL, TURN LEFT OR RIGHT AI CTION, TURN RIGHT AT THE ROBOT CROSSIN URN RIGHT AT INTERSECTION BETWEEN 5 AN 9 3 VIA KWASIBALI TAVERN, TURN LEFT AT ME GARAGE, VIA MAGISTRATE VIA AMAJUBA DIST SHIT TURN RIGHT INTO P483 ROAD TO MATUKU ASIPHEPHE ROAD PROCEED STRAIGHT ENTER D TEXTILE INDUSTRIES OR RETURN WITH SAM BBALI TAVERN, LEFT AT METHODIST, VIA SECT MAGISTRATES OFFICE VIA AMAJUBA DISTRIC R RETURN WITH SAME ROUTE TO APPROVED	ID 2 TOWARDS BEER WHOLESALE, TURN LEFT THODIST, VIA SECTION I, VIA AMAJUBA DISTRICT TRICT, VIA IKHWEZI SECTION, TURN RIGHT AT ISA NEW SETTLEMENT (PICK AND DROP) R ALBERT WESSELS DRIVE TO NEWCASTLE IE ROUTE TO MADADENI APPROVED TAXI RANK. FION 1, VIA AMAJUBA DISTRICT OFFICE, VIA TT VIA IKHWEZI SECTION, RIGHT AT MADADENI
12.14	FROM N SECTIO CLINIC OR RIGH MUZIKAYISE JU BREWERY VIA N CENTRE. AT RC INGAGANE ROE ROAD. VIA LIGH LEFT AT KIRKLA	HT. TURN RIGHT ENTER M SÉCTION. TUI NIOR PRIMARY, TURN RIGHT ENTER L S JIRGINIA SUPERMARET, VIA MADADEN BOT TURN RIGHT ENTER MAIN ROAD P JOT CROSS-OVER INGAGANE RIVER TUI IT AND TEXTILE INDUSTRIES EMABHOD	IT ENTER P SECTION ENTER ROAD FROM P1 S RN RIGHT AT ROAD INTERSECTION VIA DEDAN ECTION STRAIGHT TURN LEFT ON ROAD BETY I LIGHT INDUSTRIES, VIA BINDA HARDWARE M 483 FROM NEWCASTLE TO OSIZWENI, BUFFAL RN LEFT AT KEYWAY MOTORS ROBOT INTO AS NI TO NEWCASTLE VIA PROTECTION SERVICE KKER STREET PROCEED ACROSS TERMINUS	WEEN SECTION 7 AND SECTION 6 TO MADADENI IOYOMUHLE TAXI RANK AND COMMUNITY .O FLATS AND UTRECHT TO NEWCASTLE AT
12.15	FROM R-SECTION VIA ZENZELLE SI AMAJUBA TECH SERVICE, TURN ASIPHEPHE RO ALTERNATIVE F FROM EGESINI SCHOOL, TURN SUPERMARKET AMAJUBA TECH STRAIGHT, VIA	HOPPING COMPLEX, VIA MADADENI HO: INOLOGY CENTRE, TURN LEFT ENTER S I LEFT AT INGAGANE INTERSECTION RG AD, PROCEED STRAIGHT ENTER ALBEF ROUTE SECTION 7 R VIA KHULAKAHLE CRÈCHE LEFT AT L POST OFFICE BOX, TURN LE , VIA MADADENI HOSPITAL, TURN RIGH INOLOGY, TURN LEFT, ENTER SECTION IKHWEZI STATION, TURN RIGHT AT ASIS	SPITAL, TURN RIGHT AT INTERSECTION, VIA C SECTION 2, VIA AMAJUBA COLLEGE, VIA MAGIS BOT ROAD 483, VIA MATUKUSA NEW SETTLEN T WESSELS ROAD, VIA EMABHODINI TEXTILE E, VIA MCEBOWOLWAZI PRIMARY SCHOOL, TUI FT AT HOUSE L597, TURN RIGHT AT MAZULU F I AT ROAD INTERSECTION, VIA CRIPPLE CENT 2 ROAD, VIA AMAJUBA COLLEGE, VIA MAGISTI	IENT, AT AMATUKUSA ROBOT, TURN RIGHT INTO AND LIGHT INDUSTRIES. RN RIGHT AT MCEBOWOLWAZI PRIMARY IIGH SCHOOL, TURN LEFT AT ZENZELE 'RE, VIA EDUCATION CIRCUIT OFFICE, VIA RATES OFFICE AND SAPS STATION, PROCEED D, VIA AMBHODINI PROCEED STRAIGHT, VIA
		STREET, PROCEED ACROSS TERMINA	STREET, ENTER NEWCASTLE APPROVED TA	
12.16	2202BR2202BR0	00057621 - MADADENI TO MADADENI (SI	3HASHA KILBARCHAN)	
		STLE TAXI RANK, TURN LEFT INTO TERN HT AT ALLEN STREET.	IINUS STREET, TURN RIGHT AT VOORTREKKE	R STREET, TURN LEFT AT KIRKLAND STREET,
	ALTERNATIVE.			
	HOSPITAL NEW VILLAGE RETUR INGAGANE ROA PROCEED STRA	CASTLE PRISON TURN RIGHT INTO ALL RN SAME ROUTE ACROSS N11, LEFT INT D, TURN LEFT TO KILBARCHEN GOLF C	EN STREET, PROCEED TURN RIGHT INTON11 L	AVENUE RETURN SAME ROUTE TURN LEFT INTO THELEZI STREET VIA OLD POWERSTATION.
	ALTERNATIVE.			
	STREET, PROCI HOSPITAL STRE ROAD TO MADA PROCEED STRA APPROVED TAX	EED STRAIGHT TURN LEFT AT SUTHERI EET PROCEED STRAIGHT TURN RIGHT A DENI, OSIZWENI AND UTRECHT, TURN AIGHT ENTER VEZIBUHLE SETTLEMENT (I RANK. ALTERNATIVE TO ROUTE 11TU	AND STREET VIA PICK N PAY SHOPPING CEN ILLEN STREET VIA ARBOR PARK SUBURB, TUF RIGHT KARBOCHEM VIA KARBOCHEM PROCEE (KNOWN AS EMPONGPONGWENI) RETURN WI RN RIGHT TO BALLANGEIGCH AND RETURN AN	RN LEFT ENTER N11 TURN RIGHT INTO P483 ED STRAIGHT VIA ROY POINT CEMETERY, TH THE SAME ROUTE TO NEWCASTLE
12.17		20L98657 - MADADENI TO NEWCASTLE I		
	STREET, RIGHT MM1 STREET, P PASSENGERS, MANGOSUTHU MDLALOSE STF MANDELA ROAI	TO MP 1, PICK AND DROP, RIGHT TO M ICK UP PASSENGERS, RIGHT TO MAD 9 RIGHT TO UNNAMED STREET, PICK UP 1 BUTHELEZI ROAD, LEFT TO PRINCE SHI REET, LEFT TO AMAJUBA ROAD, PASS B	P1 STREET, PICK AND DROP, LEFT TO UNNAM (NKOSI MMJ NGUBANE), PICK UP PASSENGEF PASSENGERS, LEFT TO MR15 STREET, PICK U NGANGE ROAD, PICK UP PASSENGERS, RIGH P PETROL STATION, PASS AMAJUBA DISTRICT ZA, PICK AND DROP, LEFT TO N11, RIGHT TO A	P PASSENGERS, RIGHT TO APARINCE T TO NKOSI BHAMBATHA ROAD, LEFT TO DR. F

		transport		GAZETTE
24		Department: Transport		LGKZNG49-2023-MAR
	And a state of the	Province of KwaZulu-Natal		REGION: ALL
1)	Application Nun	nber: APP0152087	2)	Gazette Number: LGKZNG49-2023-MAR
· /	Applicant: FL M ID NO. 58020906 Association: NC		4)	Applicant Address: P.O.BOX 496 NQUTHU
	Existing Licence ID NO. NOT APF	Holder: NOT APPLICABLE	6)	3135 Existing Licence Holder Address: NOT APPLICABLE
7)	Type of applicat	ion: NEW OPERATING LICENCE	8)	Operating Licence Number: LGKZN0203000411
	Vehicle Type: M		10)	1 X 14 (SEATED) + 0 (STANDING)
11) 12.1	Region: UMZIN	0050419 - CONDITIONS/RESTRICTIONS		
	1. PASSENGERS 2. ON THE INBOI PASSENGERS M 3. ON THE RETU 4. ENTRY OR RAMUST BE SUPPL 5. WITHOUT HAN (B) OF ACT 22 O BE SUPPLIED TO 6. AT RANK, SW THE RANK, EXC 7. RANK PERMIT PARTICULAR M/ 8. THE VEHICLE 9. THE ALLOCAT GOOD FAITH AN DUE TO IT HAVII SUCH INSTANCE	IMAY BE PICKED UP AND / OR SET DOWN ONLY DESIGNAT JND TRIP TO DURBAN, PIETERMARITZBURG, EMPANGENI, IAY BE PICKED UP ON ROUTE FROM LEAVING THE MAGISI RN TRIP TO NQUTHU, NO PASSENGERS MAY BE SET DOW NKING ON PRIVATE PROPERTY IS NOT PERMITTED WITHO IED TO THE BOARD BEFORE UPLIFTING THE OPERATING F2000, PICKING UP OR SETTING DOWN OF PASSENGERS D THE BOARD. HETHER ON-STREET OR OFF-STREET, ONLY THE TAXIS T ESS VEHICLES MUST HOLD ELSEWHERE AT DESIGNATED S OR LETTERS OF AUTHORITY MUST BE PRODUCED WHE JOR TOWNS AND CITIES AND IN PARTICULAR IN RESPEC TO TO ANY ROUTE OR PORTION OF HE ROUTE IS SUBJEC D SUCH ROUTE WILL BE INVALID SHOULD IT TRANSPIRE TO GBEEN APPROVED BASED ON INCORRECT OR FALSE IN E THE OPERATING LICENCE MUST BE RETURNED TO THE	NEWCAS ERIAL OF IN UNTIL I DUT THE V LICENCE PERATOR ON SUCH HAT CAN HOLDING N UPLIFT F OF INTE VELL AS I CT TO TH HAT THE FORMATI	REACHING THE MAGISTERIAL DISTRICT OF NOUTHU. WRITTENPERMISSION OF THE LANDLORD, A COPY OF WHICH S ON A COMMON ROUTE, AS CONTEMPLATED BY SECTION 88 (2) ROUTE IS NOT PERMITTED. A COPY OF SUCH AGREEMENT MUST BE ACCOMMODATED IN THE DEMARCATED AREA MAY OCCUPY ARREARS. ING, IN RESPECT OF ALL RANKS IN MUNICIPAL ARREARS, IN R-PROVINCIAL DESTINATIONS. PERSONAL LIABILITY INSURANCE. E CONDITION THAT HAS BEEN APPROVED AND ALLOCATED IN ROUTE OR PORTION THEREOF WILL, OR HAS CAUSED CONFLICT ON SUPPLIED TO THE BOARD, OR AS A RESULT OF AN ERROR. IN
12.2	FROM GRACE S	0050412 - GRACE SUB TO NZIMANDE UB RANK, INTO AND ALONG P54, INTO R34, RIGHT INTO P2	51 AND P	ROCEED TO NZIMANDE MINE AND RETURN.
12.3	FROM NQUTHU THROUGH ESHO STANGER AND T STATION AND P SMITH STREET,	DWE, PROCEED ALONG R66,RIGHT INTO R102 TO NGINGIN TO N2,RIGHT INTO R1020/N2 AND PROCEED DIRECT TO DU ROCEED ALONG UMNGENI ROAD INTO SOLDIERS WAY, RI	DLOVU AI RBAN INT GHT INTO E TAXI RA	PASSING THROUGH MELMOTH, RIGHT INTO R66 PASSING ND PROCEED TO STANGER ALONG R102, PASSING THROUGH TO R102 INTO UMNGENI ROAD (R102) SETTING DOWN AT DURBAN LEOPOLD STREET, LEFT INTO MARKET STREET, RIGHT INTO NK AND RETURN ALONG WARWICK AVENUE, RIGHT INTO ALICE NQUTHU ALONG THE FORWARD ROUTE IN REVERSE.
12.4	FROM NQUTHU	TO ALLEN STREET AT THE LAST ROBOT TURN LEFT AND R		R,INTO R34(P41),INTO R37,LEFT INTO N11 AND PROCEED TO NEWCASTLE TAXI RANK RETURN TO NQUTHU ALONG THE
12.5	FROM NQUTHU	1047669 - NQUTHU TO EMONDLO TO EMONDLO TAXI RANK ALONG P54,TURN OFF AT MASO FURN ALONG THE FORWARD ROUTE IN REVERSE.	NDO CRO	SSING WHICH BECOMES R9 PICKING UP AND DROPPING OFF EN
12.6		0047671 - NQUTHU TO VRYHEID		
	BECOMES R14 A	ND PROCEED TO JUNCTION OF VRYHEID AND MELMOTH	ROADS W	ECOMES R9, PROCEED ALONG MONDLO/GOBINSIMBI WHICH HICH BECOMES R43 AND PROCEED TO UTRECHT STREET IN < AND RETURN ALONG THE FORWARD ROUTE IN REVERSE.
12.7		0047677 - NQUTHU TO NKANDLA		
		TAXI RANK INTO AND ALONG R68 TO FORT LOUIS,INTO AN ROUTE IN REVERSE.	D ALONG	P50-3 STRAIGHT TO NKANDLA TAXI RANK AND RETURN ALONG
12.8	FROM NQUTHU	0047657 - NQUTU TO EMPANGENI TAXI RANK ALONG THE SAME ROUTE AS IN 3ABOVE,UP TO OMES MAIN ROAD AND PROCEED DIRECT TO EMPANGEN		
12.9		0047658 - NQUTHU TO DUNDEE		
	RETURN TO NO	JTHU ALONG THE FORWARD ROUTE IN REVERSE.	TORIA ST	REET, RIGHT INTO SMITH STREET INTO DUNDEE TAXI RANK AND
12.10	FROM NQUTHU UP AND SETTIN	G DOWN PASSENGERS EN ROUTE.	(P36-2 AN	D RETURN ALONG THE FORWARD ROUTE IN REVERSE.(PICKING
12.11	FROM NONDWE R34 AND PROCE FORWARD ROU	ED INTO AND ALONG EAST STREET,LEFT INTO CHURCH S TE IN RESERVE.	D TO MON TREET A	IDLO - VRYHEID ROAD CROSSING WHICH IS R17, TURN LEFT INTO ND TURN LEFT INTO VRYHEID TAXI RANK AND RETURN ALONG
12.12		0047661 - NQUTHU TO ULUNDI		
	T-JUNCTION FR			ANGO ALONG R68, TURN LEFT TO GRAVEL ROAD P432 DOWN TO A ND ALONG R66 INTO ULUNDI TAXI RANK AND RETURN WITH SOME



# **transport**Department:

Department: Transport **Province of KwaZulu-Natal** 

## GAZETTE LGKZNG49-2023-MAR

**REGION: ALL** 

12.13	2207GY2202DH10047662 - NQUTHU TO LADYSMITH
	FROM NQUTHU TAXI RANK, INTO AND ALONG P36/1 (R68), LEFT INTO R33 TO DUNDEE, PASSING THROUGH DUNDEE ALONG VICTORIA STREET, INTO KAREL LANDMAN STREET, JOINING R68 AND PROCEED ALONG R68, BYPASSING GLENCOE, LEFT INTO ALONG N11-2 TO LADYSMITH. AT THE FIRST ROBOT, TURN LEFT INTO ILLING ROAD, AND PROCEEDS TO ILLING ROAD TAXI RANK AND RETURN ALONG THE FORWARDS ROUTE IN REVERSE
12.14	2207GY2207GY00047664 - NQUTU TO QHUDENI FROM NQUTHU TAXI RANK INTO AND ALONG R68 AND AND TURN RIGHT INTO P16/3 TO P32 KWABALOYI QHUDENI AND RETURN TO NQUTHU WITH ALONG THE FOWARD ROUTE IN REVERSE.
12.15	2207GY2207GY00047665 - SIBONGILE TO NQUTU FROM SIBONGILE ALONG L1993 INTO R68 AND PROCEED INTO NQUTHU TAXI RANK AND RETURN.
12.16	2207GY2207GY00047666 - MABULULWANE TO NQUTU FROM MABULULWANE SUB TAXI RANK INTO AND ALONG D1297 INTO R68 AND PROCEED TO NQUTHU TAXI RANK AND RETURN.
12.17	2207GY2207GY00047672 - ZICOLE TO NQUTU FROM KWAMBATHA TRADING STORE INTO AND ALONG D1347,RIGHT INTO P54 AND PROCEED TO NQUTHU TAXI RANK AND RETURN ALONG THE FORWARD ROUTE IN REVERSE.
12.18	2207GY2207GY00047673 - ST. AUGUSTINE TO NQUTU FROM AUGUSTINE'S SCHOOL INTO AND ALONG D1361,RIGHT INTO R68 AND PROCEED TO NQUTHU TAXI RANK AND RETURN ALONG THE FORWARD ROUTE IN RESERVE.
12.19	2207GY2207GY00047674 - SILUTSHANA TO NQUTU FROM SILUTSHANA SUB RANK INTO AND ALONG R68 TO NQUTHU TAXI RANK AND RETURN ALONG THE FORWARD ROUTE IN RESERVE
12.20	2207GY2207GY00047675 - HLATHI DAM TO NQUTU FROM HLATHI DAM SUB RANK INTO AND ALONG R68 TO NQUTHU TAXI RANK AND RETURN ALONG THE FORWARD ROUTE IN RESERVE.
12.21	2207GY2207GY00047676 - ISANDLWANA TO NQUTHU FROM ISANDLWANA SUB RANK INTO AND ALONG P58,TURN LEFT INTO R68 AND PROCEED TO NQUTHU TAXI RANK AND RETURN ALONG THE FORWARD ROUTE IN REVERSE.
12.22	2207GY2207GY00047678 - NCEPHENI TO NQUTU FROM NCEPHENI SUB TAXI RANK INTO AND ALONG P58,TURN INTO R68 AND PROCEED TO NQUTHU TAXI RANK AND RETURN ALONG THE FORWARD ROUTE IN RESERVE.
12.23	2207GY2207GY00050375 - MABULULWANE TO NQUTU FROM MABULULWANE SUB TAXI RANK INTO AND ALONG D1297 INTO R68 AND PROCEED TO NQUTHU TAXI RANK AND RETURN.
12.24	2207GY2207GY00050409 - HLAZAKAZI TO NQUTHO FROM HLAZAKAZI SUB TAXI RANK INTO AND ALONG D1362, INTO R68 AND PROCEED TO NQUTHU TAXI RANK AND RETURN.
12.25	2207GY2207GY00050410 - MBOKODWENI TO NQUTU FROM MBOKODWE TO NQUTHU INTO AND ALONG L1992, INTO R68 PROCEED TO NQUTHU TAXI RANK AND RETURN.
12.26	2207GY2207GY00050411 - GRACE SUB TO NQUTU FROM GRACE SUB RANK INTO AND ALONG P53 TO NQUTHU TAXI RANK AND RETURN.
12.27	2207GY2207GY00050414 - GRACE SUB TO MONDLO FROM GRACE SUB RANK TO MONDLO ALONG P411 AND RETURN.
12.28	2207GY2207GY00050415 - GRACE SUB TO DUNDEE FROM GRACE SUB RANK TO DUNDEE, INTO AND ALONG P54, LEFT INTO AND ALONG P34-2, INTO P33 INTO VICTORIA STREET, RIGHT INTO SMITH STREET, INTO THE DUNDEE TAXI RANK AND RETURN.
12.29	2207GY2207GY00050416 - GRACE SUB TO VRYHEID FROM GRACE SUB RANK TO VRYHEID, INTO AND ALONG P54, RIGHT INTO AND ALONG P34-2, INTO KERK –CHURCH STREET, TO THE VRYHEID TAXI RANK AND RETURN,
12.30	2207GY2207GY00050417 - GRACE SUB TO KINGSLEY FROM GRACE SUB RANK TO KINGSLEY, INTO AND ALONG P54 TO BLOODRIVER, LEFT INTO P34-2, INTO P33, LEFT INTO KINGSLEY, INTO AN APPROVED TAXI RANK AND RETURN.

		transport		GAZETTE
		Department:		LGKZNG49-2023-MAR
		Transport		REGION: ALL
	SAUR SAUR	Province of KwaZulu-Natal		HEGION. ALL
1)	Application Nur	nber: APP0152098	2)	Gazette Number: LGKZNG49-2023-MAR
3)	Applicant: MH N ID NO. 72032954 Association: KV		4)	Applicant Address: AA 31 SOUTH SPAINAL RD UMLAZI 4031
5)	Existing Licence ID NO. 56031408	e Holder: SP SITHOLE 857083	6)	Existing Licence Holder Address: B480 B480 UMLAZI 4031
7)	Type of applicat	tion: NORMAL TRANSFER	8)	Operating Licence Number: LGKZN1203001637
9)	Vehicle Type: M		10)	1 X 15 (SEATED) + 0 (STANDING)
11)	Region: NINGIZ			
12.1		0049767 - UMLAZI SECTION Z TO DURBAN METRO		
	RIGHT INTO 107 LEFT INTO MR6	159, RIGHT INTO SOUTH SPINAL ROAD, TURN INTO (M	R60), UMBUME	ND 2474 AND RETURN ALONG ROAD 2456, RIGHT INTO ROAD 2403, SULU ROAD TO Y SECTION PHILANI AREA AND RETURN, TURN RIGHT INTO MAYIBUYE DRIVE, TURN LEFT INTO GUM TREE
12.2	2206QB21004R0	0049768 - UMLAZI SECTION Z TO DURBAN METRO		
		LEFT JOIN UMDLEBE ROAD, RIGHT INTO ROAD 1603 IN		INTO ROAD 1603, TURN RIGHT INTO UMDLEBE ROAD, RIGHT INTO 3, 1702, UNIT 17, TURN RIGHT, JOIN MANGOSUTHU HIGHWAY AND
12.3	FROM Z RANK, .	TO NGWENYA GROVE, TURN RIGHT INTO BOYI SIMELA		HT INTO DINIZULU GROVE, TURN RIGHT INTO BHUBESI PLACE AA, LEFT INTO MUGABE ROAD, LEFT INTO SOUTH SPINAL ROAD AND
12.4	2206QB21004R0	0049766 - UMLAZI SECTION Z TO DURBAN METRO		
	SECTION, SOUT	TH SPINAL ROAD, TURN INTO BHAMBATHA STREET, TU E LN, TURN RIGHT INTO MAFUKUZELA STREET, TURN I	IRN INTO SHAI LEFT INTO MS	AA AND RETURN RIGHT INTO SOUTH SPINAL ROAD TO CC (A CIRCLE (BB). TURN RIGHT INTO BHAMBATHA STREET, TURN QHOBOZA CRESCENT, TURN LEFT INTO MNYANDU ROAD, TURN LEFT INTO SOUTH SPINAL ROAD AND PROCEED AND PROCEED AS
12.5	2206QB21004R0	0049769 - UMLAZI SECTION Z TO DURBAN METRO		
	ROAD, TURN RI TURN LEFT INT JOIN M4 FREEW	GHT INTO ROAD 2403, INTO MAYIBUYE STREET, TURN O ROAD 421 AND JOIN MANGOSUTHU HIGHWAY, V ROI	LEFT INTO PH BOT, PASS EZ , TURN LEFT IN	NZANGAKHONA CLOSE AND RETURN RIGHT INTO SOUTH SPINAL IAMBILI ROAD, P SECTION, TURN RIGHT INTO MAYIBUYE DRIVE, MBUZINI, PASS MSHIYENI HOSPITAL, PASS REUNION, JOIN M30, ITO FIELD STREET, TURN LEFT INTO PINE STREET, ALONG N REVERSE.
	ROAD, RIGHT IN INTO SARNIA RO	ITOMANGOSUTHU HIGHWAY TO SOUTH COAST ROAD	PASS WEMA,	HT INTO ROAD 1603, INTOEPHRAIM MDALA INTO MAPHUMULO MOBENI, CLAIRWOOD, LEFT INTO EDWIN SWALES VCDRIVE RIGHT WICK AVENUE, RIGHT INTO ALICE STREET, RIGHT INTO MARKET
				ING LEFT INTO EZIMBUZINI TAXI RANK OR PROCEED JOINING OLD OSI ALBERTLUTHULI FREEWAY AND PROCEED TO RANK 101/50.
	HIGHWAY INTO		OSI ALBERT LU	PITAL AND TURNING LEFT INTO AN ONRAMP TO MANGOSUTHU JTHULI FREEWAY). LEFT INTO MOORE ROAD OFF RAMP INTO ROCEED TO RANK 101/50 ON MARKET ROAD.
	ALTERNATIVE			
	ROAD, INTO LEC		ALICE STREE	ACE, RIGHT INTO STANGER STREET, LEFT INTO ORDNANCE T, RIGHT INTO MARKET ROAD AND PROCEED TO RANK 101/50 ON SE.
				INTO ALICE STREET, RIGHT INTO GREYSTREET, RIGHT INTO INK 101 AND RETURN SUBSTANTIALLY ALONG THE SAME ROUTE

	<b>transport</b> Department:         Transport         Province of KwaZulu-Natal		GAZETTE LGKZNG49-2023-MAR REGION: ALL
1)	Application Number: APP0152117	2)	Gazette Number: LGKZNG49-2023-MAR
3)	Applicant: VD THWALA ID NO. 7110125666081 Association: SIZWE TRANSPORT ASSOCIATION (LADYSMITH	<b>4)</b> H)	Applicant Address: P.O BOX 10030 LADYSMITH 3370
5)	Existing Licence Holder: NOT APPLICABLE ID NO. NOT APPLICABLE	6)	Existing Licence Holder Address: NOT APPLICABLE
7)	Type of application: NEW OPERATING LICENCE	8)	Operating Licence Number: NOTAVAILABLE
9)	Vehicle Type: MINIBUS	10)	1 X 15 (SEATED) + 0 (STANDING)
11)	Region: UTHUKELA		
12.1	2202DH1205GJ10053237 - LADYSMITH TO JOHANNESBURG: FROM LADYSMITH, ALEXANDRA STREET, VIA FORBES STREET, QUEEN STREET, LYELL STREET, KING STREET, PORT STREET, R103 TO N3, VIA HARRISMITH, WARDEN, VILLIERS, HEIDELBERG, DROP AT VOSLOORUS TO JOHANNESBURG, VIA M2 WEST TO HARROW ROAD, COMMISSIONER STREET, RISSIK STREET TO PARK CITY WHERE DROP AND RETURNED TO THE SAME ROUTE BACK TO LADYSMITH.		

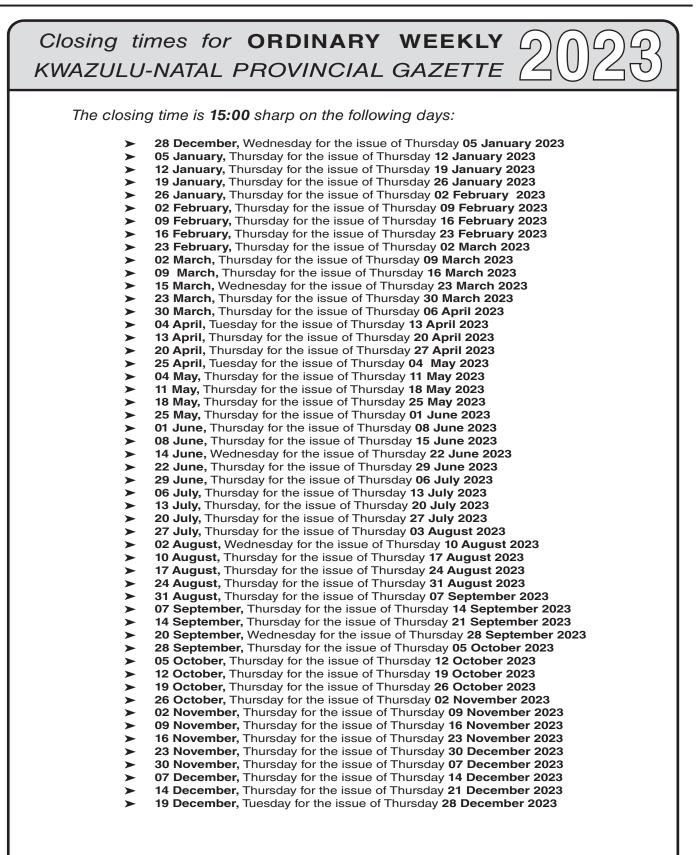
		<b>transport</b> Department: Transport Province of KwaZulu-Natal		GAZETTE LGKZNG49-2023-MAR REGION: ALL
1)	Application Nun	nber: APP0152133	2)	Gazette Number: LGKZNG49-2023-MAR
3)	Applicant: JS KI ID NO. 58010358 Association: MA		4)	Applicant Address: P.O BOX 6413 MADADENI 2951
5)	Existing Licence ID NO. NOT APP	e <b>Holder</b> : NOT APPLICABLE <sup>•</sup> LICABLE	6)	Existing Licence Holder Address: NOT APPLICABLE
7)	Type of applicat	ion: NEW OPERATING LICENCE	8)	Operating Licence Number: LGKZN0103000775
9)	Vehicle Type: M	INIBUS	10)	1 X 13 (SEATED) + 0 (STANDING)
11)	Region: AMAJU	BA		
12.1	1 2202BR2100F500057618 - MADADENI TO NEWCASTLE FROM R-SECTION TAXI RANK R826 HOUSE RIGHT, ENTER ROAD BETWEEN R-SECTION AND SECTION 6, TURN LEFT RASTA PAZZA SHOP, STRAIGHT, VIA ZENZELE SHOPPING COMPLEX, VIA MADADENI HOSPITAL, TURN RIGHT AT INTERSECTION, VIA CRIPPLE CENTRE AND VIA CIRCUIT OFFICE, VIA AMAJUBA TECHNOLOGY CENTRE, TURN LEFT ENTER SECTION 2, VIA AMAJUBA COLLEGE, VIA MAGISTRATES OFFICES AND MADADENI POLICE SERVICE, TURN LEFT AT INGAGANE INTERSECTION ROBOT ROAD 483, VIA MATUKUSA NEW SETTLEMENT, AT AMATUKUSA ROBOT, TURN RIGHT INTO ASIPHEPHE ROAD, PROCEED STRAIGHT ENTER ALBERT WESSELS ROAD, VIA EMABHODINI TEXTILE AND LIGHT INDUSTRIES. ALTERNATIVE ROUTE FROM EGESINI SECTION 7 R VIA KHULAKAHLE CRÈCHE, VIA MCEBOWOLWAZI PRIMARY SCHOOL, TURN RIGHT AT MCEBOWOLWAZI PRIMARY SCHOOL, TURN LEFT AT L POST OFFICE BOX, TURN LEFT AT HOUSE L597, TURN RIGHT AT MAZULU HIGH SCHOOL, TURN LEFT AT ZENZELE SUPERMARKET, VIA MADADENI HOSPITAL, TURN RIGHT AT ROAD INTERSECTION, VIA CRIPPLE CENTRE, VIA EDUCATION CIRCUIT OFFICE, VIA AMAJUBA TECHNOLOGY, TURN LEFT, ENTER SECTION 2 ROAD, VIA AMAJUBA COLLEGE, VIA MAGISTRATES OFFICE AND SAPS STATION, PROCEED STRAIGHT, VIA IKHWEZI STATION, TURN RIGHT AT ASIPHEPHE ROAD, ENTER ALBERT WESSELS ROAD, VIA AMABHODINI PROCEED STRAIGHT, VIA PROTECTION SERVICES, TURN RIGHT, ENTER ALLEN STREET, PROCEED STRAIGHT, TURN LEFT AT KIRKLAND STREET, TURN RIGHT AT VOORTREKKER STREET, PROCEED ACROSS TERMINAL STREET, ENTER NEWCASTLE APPROVED TAXI RANK AND RETURN WITH SAME ROUTE TO MADADENI SECTION.			
12.2	2202BR2202BS0057622 - MADADENI TO OSIZWENI FROM MADADENI TO OSIZWENI TOWNSHIP FROM MAGISTRATE OFFICE, MADADENI TOWNSHIP, TURN LEFT ENTER ROAD BETWEEN SECTION 2 AND MUNICIPALITY OFFICES. TURN RIGHT AT BP GARAGE PROCEED STRAIGHT VIA IMBONGOLWENI CHURCH, VIA KHUZANI SHOPPING CENTRE VIA METHODIST CHURCH, SECTIONS 1 PROCEED STRAIGHT AT FOUR WAY STOP ON ROAD BETWEEN RIVERSIDE HOUSES AND SECTION 3 TURN RIGHT AT KWAMABOYA. VIA EHASHINI STOP. VIA ST HOHN CHURCH, TURN RIGHT AT CHECKERS SHOPPING CENTRE VIA CLINIC SECTION 3, TURN RIGHT AT KWAMABOYA. VIA EHASHINI STOP. VIA ST HOHN CHURCH, TURN RIGHT AT CHECKERS SHOPPING CENTER VIA CLINIC SECTION 3, TURN RIGHT AT KWAMABOYA. VIA EHASHINI STOP. VIA ST HOHN CHURCH, TURN RIGHT AT CHECKERS SHOPPING CENTER VIA CLINIC SECTION 3, TURN RIGHT AT CLINIC, AND PROCEED VIA MADADENI LIBRARY, VIA BEER WHOLESALE DEPORT, VIA MAZIBUYE TESTING STATION. PROCEED STRAIGHT, AT ZENZELE SHOPPING CENTER, TURN RIGHT ATN DTURN LEFT VIA MADADENI HOSPITAL ROAD BETWEEN SECTION 6 AND MADADENI HOSPITAL, TURN LEFT AT AMAZULU HIGH SCHOOL, TURN RIGHT AT ROAD INTERSECTION (ROAD BETWEEN SECTION 6 AND SECTION, VIA MADDAD SHOPPING ENTERPRISE, TURN RIGHT AT MADADENI BREWERY VIA MOYOMUHLE TAXI RANK, TURN LEFT AT THE ROBOT ENTER ROAD TO OSIZWENI AND UTRECHT VIA NINE MILE STOP, VIA BLAAUBOSCH AREA, TURN RIGHT AT EMPANGENI, TURN LEFT AT THE ROBOT ENTER ROAD TO OSIZWENI AND UTRECHT VIA NINE MILE STOP, VIA BLAAUBOSCH AREA, TURN RIGHT AT EMPANGENI, TURN LEFT AT THER OSIZWENI TOWNSHIP (SOUTH), PROCEED STRAIGHT VIA AND HLANGANANI SHOPPING CENTRE, PROCEED STRAIGHT, TURN RIGHT AT KWAMASHU STOP, TURN LEFT AT MPHAZIMA RESTAURANT AND HLANGANANI SHOPPING CENTRE, PROCEED STRAIGHT, TURN RIGHT AT ROAD INTERSECTION VIA OSIZWENI BUSINESS ARE, VIA POST OFFICE (OSIZWENI) AND S.A.P.S. STATION, TURN LEFT PROCEED STRAIGHT TO TOP TANK, TURN LEFT KAMBHOKO (SAND SUPPLY DEPORT) VIA LONG HOMES HOUSING, TURN RIGHT AT MATSHEKETSHENI SECTION, VIA KWA BOB SHOPPING CENTRE, AND MASCHAPASINI, TURN LEFT AT DEPOT. ON THE THIRD ROAD FROM KHUZANI SHOPPI			
12.3	2100F52202BQ0	0057623 - NEWCASTLE TO NEWCASTLE (IMPONDO/BAHLOK	AZI)	
	STREET, VIA PIC PROCEED VIA C CHEMSFORD R CHEMPSFORD F SAME ROAD R62 RIGHT AT CHEL	CK N PAY SHOPPING CENTRE, PROCEED STRAIGHT VIA CA ALTEX GARAGE (PETROL), VIA RICHVIEW CIVIC HALL, VIA E DAD, VIA FARMERS ASSOCIATION AUCTION SALE, TURN RII GOAD, PROCEED STRAIGHT. AT CHEMPSFORD DAM, TURN 21 FROM HAIGH SCHOOL VIA CHEMSFORD WATER WORKS MSFORD DAM. RETURN WITH THE SAME ROUTE TO NEWC/	PRICORI BABS SC GHT TO I RIGHT IN RETUR	URN LEFT AT GURTHERLAND STREET, TURN RIGHT AT SCOTTS NA HOTEL, ENTER BOUNDARY STREET AT LENOXTON TOWNSHIP, RAP YARD, VIA NCANDU COMBINED SCHOOL, TURN LEFT AT ROAD D502 TO EKUSENI YOUTH DEVELOPMENT CENTRE, ENTER ITO ROAD R621 TO BAHLOKAZI HIGH SCHOOL. RETURN WITH THE N WITH THE SAME ROUTE FROM GIJIMA SCHOOL R621, TURN PPROVED TAXI RANK.
12.4	FROM NEWCAS ROAD R34 TO M	EMEL TURN RIGHT WITH EELIFEES STREET TO APPROVED	34 KIRK MEMEL	STREET TURN LEFT TO31 ALLEN STREET AND TURN LEFT TO SDORP TAXI RANK AND RETURN USING THE SAME ROUTE.
12.5	FROM NEWCAS ALLEN STREET R621 ROAD TO S	PROCEED STRAIGHT TO ARBOR PARK SUBURB, TURN RIG	HT INTO	EKKER STREET TURN LEFT KIRKLAND STREET, TURN RIGHT INTO N11 ROAD PROCEED STRAIGHT TO BALLENGICH TURN LEFT INTO DANNHAUSER TOWN TURN LEFT TO DANNHAUSER APPROVED

1		transport		CAZETTE	
2		Department:		GAZETTE LGKZNG49-2023-MAB	
		Transport			
	ALLANDER SILVE	Province of KwaZulu-Natal		REGION: ALL	
1)	Application Nun	nber: APP0152149	2)	Gazette Number: LGKZNG49-2023-MAR	
3)	Applicant: GP X		4)	Applicant Address:	
	ID NO. 58100401 Association: UN	149087 IZIMKHULU TAXI OWNERS ASSOCIATION		P O BOX 204 UMZIMKHULU 3297	
5)	Existing Licence ID NO. 48042856	e Holder: ME XABA 387084	6)	Existing Licence Holder Address: STRANGERS REST FARM UMZIMKHULU UMZIMKHULU KWA-ZULU NATAL 3297	
7)	Type of applicat	tion: DECEASED TRANSFER	8)	Operating Licence Number: LKNKZN0146370	
9)	Vehicle Type: N		10)	1 X 13 (SEATED) + 0 (STANDING)	
11)	Region: HARRY				
12.1	FROM UMZIMKU TURN RIGHT JO		EED AND	O AND PASS IBISI TOWNSHIP, RIETVLEI LOCATION PROCEED AND TURN LEFT JOIN R56 PASS CEDAVILLE PROCEED AND TURN RIGHT TE.	
12.2	PROCEED AND	3100LL21009Z10047056 - FROM UMZIMKULU TAXI RANK TURN RIGHT JOIN R576 PROCEED PASS CLYDSDALE J.S.S. PROCEED AND PASS IBISI/ SHIP PROCEED AND PASS RIETVLEI LOCATION PROCEED AND PASS NGQUMARHENI JUCTION PROCEED AND TURN RIGHT JOIN R56, PASS WIMPY PROCEED AND JOIN HOPE STREET TURN RIGHT JOIN DOWER STREET TO KOKSTAD TAXI RANK AND RETURN ON THE SAME ROUTE.			
12.3	3100L2206L510047062 - UMZIMKHULU TO DURBAN UMZIMKHULU TAXI RANK TURN LEFT JOIN R56 PROCEED PASS IXOPO PASS RICHMOND PROCEED AND TURN RIGHT JOIN UMLAAS ROAD AND JOIN N3 PASS CAMPERDOWN PASS MARIAN HILL TOLL PLAZA PROCEED AND TURN LEFT TO M1 RICHMOND ROAD OFF RAMP TURN LEFT TO RICHMOND ROAD PROCEED JOIN M31 OLD MAIN ROAD (DROP OFF) AND PROCEED AND TURN RIGHT TO CROMPTON ROAD OFF RAMP TURN LEFT TO RICHMOND ROAD PROCEED JOIN M31 OLD MAIN ROAD (DROP OFF) AND PROCEED AND TURN RIGHT TO CROMPTON ROAD TURN LEFT TO M13 PROCEED AND TURN RIGHT TO BEREA ROAD JOIN WEST STREET AND TURN LEFT TO BROOK ROAD AND TURN TO DURBAN THEATRE LANE TAXI RANK. PINETOWN ALTERNATIVE ROUTE:FROM UMZIMKULU TAXI RANK TURN RIGHT JOIN R56 PASS IXOPO,PASS RICHMOND TURN RIGHT TO UMLAAS ROAD JOIN N3 TAKE M13 OFF RAMP PROCEED ON M13 TURN LEFT TO M31 OLD MAIN ROAD (DROP OFF PROCEED AND TURN RIGHT TO CROMPTON TURN LEFT TO M13 JOIN N3 PROCEED TURN RIGHT TO BEREA ROAD JOIN WEST STREET AND TURN LEFT TO BROOK ROAD AND TURN RIGHT TO DURBAN THEATRE LANE TAXI RANK. RETURN ROUTE:FROM THEATRE LANE TAXI RANK JOIN WEST STREET TURN LEFT TO RUSSELL STREET TURN LEFT TO PINE STREET JOIN N3 PASS MARIAN HILL,PASS CAMPER DOWN TURN LEFT TO UMLAAS ROAD TURN LEFT TO R56 PASS RICHMOND PASS IXOPO PROCEED TURN RIGHT TO UMZIMKHULU TAXI RANK.				
12.4	3100LL3100LI10047063 - UMZIMKULU - UMTATA				
	FROM UMZIMKULU TAXI RANK TURN RIGHT JOIN R56 PASS CLYDESDALE LOCATION PROCEED AND PASS IBISI LOCATION PROCEED AND PASS RIETVLEI LOCATION AND HOSPITAL PROCEED AND TURN LEFT JOIN N2 PASS MT. AYLIFF PASS MT. FRERE. THERE ARE DROP OFFS, PASS QUMBU. THERE ARE DROP OFFS PROCEED AND PASS TSOLO BRANCH PROCEED PASS NORTH CREST CROSS UMTATA BRIDGE PROCEED AND TURN RIGHT. JOIN EAGLE STREET TO UMTATA MAIN TAXI RANK AND RETURN ON THE SAME ROUTE.				
12.5	3100LL22068T10	047952 - UMZIMKULU - PIETERMARITZBURG			
	FROM UMZIMKHULU TAXI RANK TURN LEFT JOIN R56 PASS IXOPO PROCEED AND PASS RICHMOND PROCEED AND PASS THORNVILLE PROCEED AND JOIN ALEXANDER PROCEED TURN LEFT JOIN CHIEF ALBERT STREET PROCEED TURN RIGHT JOIN LANGALIBALELE STREET PROCEED TURN LEFT JOIN BOSCHOF TURN LEFT TO SHOPRITE PIETERMARITZBURG TAXI RANK AND RETURN ON THE SAME ROUTE.				
12.6	3100LL31000500047954 - FROM UMZIMKHULU TAXI RANK TURN LEFT JOIN R56 PROCEED AND PASS CARISBROOK STATION PROCEED AND PASS AND HOPEWELL BRANCH AND TURN LEFT JOIN MARGARET STREET PASS IXOPO HIGH SCHOOL PROCEED AND PASS KFC AND TURN RIGHT TO IXOPO TAXI RANK AND RETURN ONTHE ROUTE. N.B:THERE ARE PICK-UPS AND DROP-OFFS ALONG THE WAY.				
12.7	CLYDESDALE PI RIGHT TO RIETV TURN LEFT AT M STREET PROCE	3100LL21007710047955 - FROM UMZIMKULU TO DESTINATION :HARDING FROM UMZIMKULU TAXI RANK TURN RIGHT JOIN R56 PROCEED AND PASS CLYDESDALE PROCEED AND PASS IBISI TOWNSHIP PROCEED AND PASS RIETVLEI SECONDARY SENIOR SECONDARY SCHOOL PROCEED AND TURN RIGHT TO RIETVLEI TAXI RANK AND HOSPITAL THERE ARE DROP-OFF AND PICK-UPS RETURN BACK AND TURN RIGHT JOIN R56 PROCEED ABND TURN LEFT AT MAGALELA JOIN N2 DROP -OFF AND PICK-UPS PROCEED AND TURN RIGHT JOIN MARCHISON STREET AND CROSS MASGRAVE STREET PROCEED AND TURN LEFT JOIN FIELD STREET TO HARDING TAXI RANK AND RETURN ON THE SAME ROUTE.			
12.8	3100LL3100LL00	047956 - UMZIMKULU - RIETVLEI			
	FROM UMZIMKHULU TAXI RANK TURN RIGHT JOIN R56 PROCEED AND PASS CLYDESDALE PASS MABHOLIDI BRANCH AND THERE ARE DROP-OFFS & PICK-UPS PASS STRAL HOEK BRANCH (DROP-OFF & PICK-UPS) PROCEED TO ELUTHUMENI THERE ARE (DROP-OFFS & PICK UPS) PROCESS TO KWAZULU AND SLOVAS (DROP-OFFS & PICK-UPS) PROCESS TO DUZE & S.DAMOYI THERE ARE (DROP-OFFS & PICK-UPS) PROCEED AND CROSS MATUGULU BRIDGE, TO MLOZANA (DROP-OFFS & PICK-UPS) PROCEED AND CROSS IBISI LOCATION TO ESIMPINTSHWENI & ESIHLAHLENI (DROP-OFFS & PICK-UPS) PROCEED & CROSS ELUCINGWENI BRIDGE TO KOKSHILL STOP (DROP-OFF & PICKUPS) PROCEED TO KWANKOSI STOP (DROP-OFFS & PICK-UPS) PROCEED TO KWANKOSI STOP (DROP-OFFS & PICK-UPS) PROCESS & PASS GRAVE YARD TO PHOLAPAKI & MAHOBE BRANCH (DROP-OFFS & PICK-UPS) PROCEED TO KWANKOSI STOP (DROP-OFFS & PICK-UPS) PROCESS AND SROVE YARD TO PHOLAPAKI & MAHOBE BRANCH (DROP-OFFS & PICK-UPS) PROCEED ASS KWANKOBILA SCHOOL & RIETVLEI J.S.S. PROCEED AND CROSS DONKERHOEK BRIDGE & PASS BRIDGE PASS ERHAWUKA BRANCH TURN RIGHT TAXI RANK AND RETURN ON THE SAME ROUTE.				

	<b>transport</b> Department:         Transport         Province of KwaZulu-Natal		<b>GAZETTE</b> LGKZNG49-2023-MAR REGION: ALL	
1)	Application Number: APP0152186	2)	Gazette Number: LGKZNG49-2023-MAR	
3)	Applicant: BN MCHUNU ID NO. 8210235792089 Association: KEAST DRIFT TAXI OWNERS ASSOC.	4)	Applicant Address: PO BOX 2402 TUGELA FERRY	
5)	Existing Licence Holder: NOT APPLICABLE ID NO. NOT APPLICABLE	6)	3010 Existing Licence Holder Address: NOT APPLICABLE	
7)	Type of application: NEW OPERATING LICENCE	8)	Operating Licence Number: NOTAVAILABLE	
9)	Vehicle Type: MINIBUS	10)	1 X 15 (SEATED) + 0 (STANDING)	
11)	Region: UMZINYATHI			
12.1	21004S21004S00056095 - KEATES DRIFT TO EMABOVINI.			
	FROM KEATS DRIFT TO TAXI RANK INTO R33 INTO EMABOVINI, AND AND PROCEED TO EMABOMVINI TAXI RANK AND RETURN.	INTO D1268 PAS	SS LATA, MKHUPHULA KWAMTOLO AND PASS KWA-JELASI STORE	
12.2	21004S21004S00056096 - KEATES DRIFT TO MUDEN			
	FROM KEATES DRIFT TAXI ON R33 TURN RIGHT ON R22 PICK AND DROP UNTIL T- JUNCTION OF MUDEN INTO GREYTOWN ROAD TURN INTO MUDEN AND PROCEED TO MUDEN TAXI RANK AND RETURN TO KEATES DRIFT.			
12.3	21004S21004S00056100 - KEATES DRIFT TO TUGELA FERRY			
	FROM KEATS DRIFT TAXI RANK ON R33, INTO DUNDEE ROAD , PAS HOSPITAL ALONG R33 ROAD, AND PROCEED TO TUGELA FERRY TA	S TUGELA FERI AXI RANK AND R	RY AND PASS FABENI, KOPI, MZISHO, CHURCH OF SCOTLAND ETURN.	
12.4	21004S2100H310056098 - KEATES DRIFT TO PITERMARITZBURG AND	D RETURN		
	FROM KEATES DRIFT TAXI RANK ON R33, INTO GREYTOWN ROAD, ON THE T-JUNCTION OF R33, TURN INTO R74, TURN RIGHT INTO DURBAN ROAD, ON THE SECOND ROBOT TURN LEFT JOIN R33 AND PASS NEWHARNOVER, MPOLWENI, DROP PASSENGERS, AND PROCEED TO PIETERMARITZBURG INTO CHURCH STREET AND PROCEED TO PIETERMARITZBURG APPROVED TAXI RRANK AND RETURN.			
12.5	21006S21004R10056057 - KEAST DRIFT TO DURBAN FROM THE RANK OF R33 GREYTOWN ROUTE ON T JUNCTION OF R33 AND R74, TURN RIGHT TO JOIN DURBAN ROAD ON THE SECOND ROBOT, TURN LEFT AND JOIN R33 PM BURG ROAD STRAIGHT TO JOIN CHURCH STREET, TURN LEFT TO COMMERCIAL ROAD DIRECT TO N3, TURN LEFT TO OLD MAIN ROAD TO PINETOWN AND DROP OUR PASSENGERS IN ALL THE RANKS IN PINETOWN.			
	FROM PINETOWN REJOIN N3 TO DURBAN AND DROP OUR PASSENGERS BACK TO KEATS DRIFT.			
12.6	21006S21006S00056058 - KEATES DRIFT TO GREYTOWN FROM KEATES DRIFT TO GREYTOWN AND RETURN FROM THE RANK OF R33 DUNDEE GREYTOWN ROUTE PICK AND DROP EMAWOZENI, INGOME, KWASHOBENI T JUNCTION OF ROAD R74 THEN TURN RIGHT JOIN DURBAN STREET TURN LEFT TO MAITLAND STREET TO SARGEAUNT STREET ON OFF LOAD PASSENGERS THERE SOME TIMES WE DELIVER PASSENGERS AROUND IN TOWN AND IN HOSPITAL AS WELL AS TO TAXI RANK IN SARGEAUNT STREET. TAKE PASSENGERS FROM GREYTOWN AND RETURN TO KEATES DRIFT AND DOING THE SAMETHING DONE WHEN GOING TO GREYTOWN. ON ARRIVAL TO KEATES DRIFT WE DELIVER PASSENGERS TO ESIPHONGWENI, FABENI, KOPI, EMBONGWENI WE TURN TO PASSENGERS TO KWANXAMALALA AND RETURN.			
12.7	KZPRERC2704175 - KEATES DRIFT TO JOHANNESBURG			
	FROM KEATES DRIFT ON R33 DUNDEE ROAD PASS DUNDEE, NEWCASTLE, VOLKRUST STANDERTON, HELDELBURG AND JOIN N3 TO PROCEED TO BOKSBURG VOLSOORUS TAXI RANK PROCEED ALONG BARRY MARIS ROAD R21 MET M43 ON RAMP INTO N3 PROCEED WITH N3 TO M17 OFF RAMP INTO OFF LOAD AND RETURN ALONG FORWARD ROUTE INTO OFF RAMP BENROSE ROSE TURN RIGHT INTO VICKERS ROAD TURN LEFT INTO MAIN REEF ROAD TURN LEFT INTO UNDERSON STREET TURN LEFT AND TURN RIGHT INTO FARADAY TAXI RANK DROP OFF. TURN RIGHT INTO VONVILLEGH STREET AND DROP OFF, TURN LEFT INTO JEPPE STREET DROP OFF TURN RIGHT INTO SAUER STREET AND DROP OFF BREE TURN LEFT INTO TWIST STREET AND DROP TURN RIGHT INTO NOORD STREET DROP OFF AND RETURN INTO KWAMAIMAI TEMPORARY TAXI RANK JOHANNESBURG LOADING AND RETURN BACK WITH SAME ROUTE.			
12.8	KZPRERC2704322 - KEATES DRIFT TO WEENEN			
	FROM KEATES DRIFT ON R TAXI RANK TURN RIGHT INTO D276, TURN RIGHT INTO RETIEF STREET THAN TURN RIGHT INTO VOORTREKKER STREET, TURN LEFT INT VALLEY STREET STRAIGHT AND THAN TURN RIGHT INTO WEENEN TAXI RANK DROP OFF AND PICK UP AND RETURN WITH PASSENGERS USING THE SAME ROUTE.			

		<b>transport</b> Department: Transport <b>Province of KwaZulu-Natal</b>		GAZETTE LGKZNG49-2023-MAR REGION: ALL
1)	Application Num	ber: APP0152204	2)	Gazette Number: LGKZNG49-2023-MAR
3)	Applicant: AS M ID NO. 81111604 Association: TU		4)	Applicant Address: P.O BOX 51 TUGELA FERRY 3010
5)	Existing Licence ID NO. NOT APP	• Holder: NOT APPLICABLE LICABLE	6)	Existing Licence Holder Address: NOT APPLICABLE
7)	Type of applicat	ion: NEW OPERATING LICENCE	8)	Operating Licence Number: NOTAVAILABLE
9)	Vehicle Type: M		10)	1 X 15 (SEATED) + 0 (STANDING)
11)	Region: UMZINY	ΆΤΗΙ		
12.1				/ R33, TURN RIGHT INTO P1272 PASS SIVIVANENI PICK AND DROP, II DROP OFF AND PICK UP AND RETURN USING THE SAME ROUTE
12.2	2202C722068T10052777 - TUGELA FERRY TO PIETERMARITZBURG FROM APPROVED TAXI RANK IN TUGELA FERRY INTO R33 PASS GREYTOWN, PASS NEW HANOVER INTO OLD GREYTOWN ROAD INTO PIETERMARITZBURG TAXI RANK, RETURN ALONG FORWARD ROUTE IN REVERSE.			
12.3	2202DH1205GJ10052783 - TUGELA FERRY TO JOHANNESBURG: FROM APPROVED RANK IN TUGELA FERRY PASS POMEROY,DUNDEE PASS NEW CASTLE PASS VOLKSRUST,STANDERTON PASS BALFOUR INTO HEIDELBURG INTO N3 PROCEED TO JOHANNESBURG TAXI RANK OFFLOAD, LOAD AND RETURN ALONG THE FORWARD ROUTE IN RESERVE.			
12.4	2202DH2202C710052780 - TUGELA FERRY TO GREYTOWN FROM APPROVED TAXI RANK IN TUGELA FERRY INTO R33 ROADS, PASS KEATES DRIFT - INTO GREYTOWN TAXI RANK RETURN ALONG THE SAME ROUTE.			
12.5	2202DH2202DH00052781 - TUGELA FERRY TO POMEROY FROM APPROVED TAXI RANK IN TUGELA FERRY INTO R33 AND PROCEED TO POMEROY TAXI RANK, RETURN ALONG THE SAME ROUTE.			
12.6	2202DH2206LS10052782 - TUGELA FERRY TO DURBAN FROM APPROVED TAXI RANK IN TUGELA FERRY INTO R33 PASS GREYTOWN PASS NEW HANOVER INTO OLD GREYTOWN ROAD INTO N3 DROP OFF PASSENGERS ONLY AT PINETOWN M13, BACK INTO N3 INTO ALICE STREET DROP AND LOAD PASSENGERS, RETURN ALONG THE FORWARD ROUTE IN RESERVE.			
12.7	OPHATHE AREA		JSANI, PASS KV	-KOPI TURN RIGHT INTO P368 PASS MBANGWENI AREA, PASS VA-NHLIWE TURN INTO REIEF STRAIGHT TO WEENEN THEN TURN FAXI RANK AND RETURN ALONG THE SAME ROUTE.

This gazette is also available free online at www.gpwonline.co.za



Printed by and obtainable from the Government Printer, Bosman Street, Private Bag X85, Pretoria, 0001. Contact Centre Tel: 012-748 6200. eMail: info.egazette@gpw.gov.za Publications: Tel: (012) 748 6053, 748 6061, 748 6065