

KwaZulu-Natal Province KwaZulu-Natal Provinsie

Isifundazwe saKwaZulu-Natali

Provincial Gazette • Provinsiale Koerant • Igazethi Yesifundazwe


(Registered at the post office as a newspaper) • (As 'n nuusblad by die poskantoor geregistreer) (Irejistiwee njengephephandaba eposihhovisi)

Vol: 17

PIETERMARITZBURG 28 DECEMBER 2023 28 DESEMBER 2023

No: 2639

Part 1 of 2



IMPORTANT NOTICE:

THE GOVERNMENT PRINTING WORKS WILL NOT BE HELD RESPONSIBLE FOR ANY ERRORS THAT MIGHT OCCUR DUE TO THE SUBMISSION OF INCOMPLETE / INCORRECT / ILLEGIBLE COPY.

No future queries will be handled in connection with the above.

Contents

No.		Gazette No.	Page No.
	PROVINCIAL NOTICES • PROVINSIALE KENNISGEWINGS		
634	Road Carrier Permit: KwaZulu-Natal	2639	3

PROVINCIAL NOTICES • PROVINSIALE KENNISGEWINGS

PROVINCIAL NOTICE 634 OF 2023

	transport Department: Transport Province of KwaZulu-Natal		GAZETTE LGKZNG34-2023-NOV REGION: ALL	
1)	Application Number: APP0165696	2)	Gazette Number: LGKZNG34-2023-NOV	
3)	Applicant: NE SIBIYA ID NO. 6501050886085 Association: MAHLABATHINI-ULUNDI TRANS. ASSOCIATION	4)	Applicant Address: P O BOX 11254 ULUNDI 3838	
5)	Existing Licence Holder: NOT APPLICABLE ID NO. NOT APPLICABLE	6)	Existing Licence Holder Address: NOT APPLICABLE	
7)	Type of application: NEW OPERATING LICENCE	8)	Operating Licence Number: LGKZN0803000747	
9)	Vehicle Type: MINIBUS	10)	1 X 15 (SEATED) + 0 (STANDING)	
11)	Region: ZULULAND			
12.1	2206YH21004R10051909 - ULUNDI TO DURBAN			
	FROM ULUNDI PLAZA TAXI RANK JOIN PRINCESS MAGOGO ROAD AND JOIN R66, PROCEED LEFT ALONG R66 UNTIL JOINING DOKODWENI RAM PLAZ STRAIGHT INTO N3. PROCEED ALONG N3 UNTIL DURBAN, TURN LEFT INTO ALICE STREET AND OFF-LOAD, TURN RIGHT UMNGENI ROAD (R102) AND TURN RIGHT INTO OSBORNE TAXI RANK (DURBAN STATION) OFF-LOAD AND LOAD, PROCEED WITH STAMFORT HILL ROAD AND TURN RIGHT INTO ARGYLE STREET (M4) NORTH COAST, TURN LEFT INTO UMHLANGA RIDGE INTO N2 NORTH OR PROCEED WITH M4 NORTH AND JOIN N2 NORTH AT BALLITO JUNCTION. RETURN TO ULUNDI PLAZA TAXI RANK USING THE SAME ROUTE.			
12.2	2206YH2207XJ10051905 - ULUNDI TO EMPANGENI			
	FROM ULUNDI PLAZA TAXI RANK JOIN PRINCESS MAGOGO ROAD AN BIYELA STREET TO OK TAXI RANK, OFFLOADING AND LOADING , RE PLAZA TAXI RANK USING THE SAME ROUTE.			
12.3	2206YH2206Y410051906 - ULUNDI TO MELMOTH			
	FROM ULUNDI PLAZA TAXI RANK JOIN PRINCESS MAGOGO ROAD AN MELMOTH, TURN LEFT INTO VICTORIA STREET INTO MELMOTH TAXI	ND PROCEED TO I RANK. RETUR	O KIND DINIZULU HIGHWAY (R66) AND JOIN R34, TURN LEFT TO IN TO ULUNDI PLAZA TAXI RANK USING THE SAME ROUTE.	
12.4	2206YH2207J510051907 - ULUNDI TO VRYHEID			
	FROM ULUNDI PLAZA TAXI RANK JOIN PRINCESS MAGOGO ROAD AN PROCEED ALONG THE ROAD INTO VRYHEID AND JOIN CHURCH STR STRETCH CRESCENT STREET DIRECT TO THE RAILWAY STATION TA	REET INTO VRYI	HEID PLAZA TAXI RANK, OFF-LOAD AND LOAD. PROCEED TO	
12.5	2206YH22076I10051908 - ULUNDI TO NONGOMA			
	FROM ULUNDI PLAZA TAXI RANK JOIN PRINCESS MAGOGO ROAD AN TO NONGOMA, OFF-LOAD AND LOAD. RETURN TO ULUNDI PLAZA TA			
12.6	2206YH2209QU10051910 - ULUNDI TO MANDINI			
	FROM ULUNDI PLAZA TAXI RANK JOIN PRINCESS MAGOGO ROAD AN GINGINDLOVU, TURN RIGHT INTO MANDINI ROAD AND PROCEED TO SAME ROUTE.			
12.7	2206YH11008Z10051912 - ULUNDI TO JOHANNESBURG			
	FROM ULUNDI PLAZA TAXI RANK JOIN PRINCESS MAGOGO ROAD AND JOIN R66 SOUTH, PROCEED AND JOIN R34 NORTH, JOIN N11 NORTH TO R23 PASSING VOLKRUST AND JOIN N3 NORTH AND TURN LEFT INTO VOSLOORUS TAXI RANK, OFFLOAD AND REJOIN N3 NORTH. JOIN M1 NORTH INTO M2 EAST TURNING INTO RISSIK STREET PROCEED AND TURN RIGHT INTO DEVILLIERS STREET AND TURN LEFT INTO WANDERERS STREET, PARK CITY TAXI RANK, OFF-LOAD AND LOAD. RETURN TO ULUNDI PLAZA TAXI RANK USING THE SAME ROUTE.			
12.8	2206YH2207EP10051913 - ULUNDI TO NKANDLA			
	FROM ULUNDI PLAZA TAXI RANK JOIN PRINCESS MAGOGO ROAD AN PROCEED TO NKANDLA TAXI RANK, OFF-LOAD AND LOAD. RETURN	ND JOIN R66 SC TO ULUNDI PL/	UTH AND JOIN R68 NORTH. TURN LEFT INTO NKANDLA ROAD AND AZA TAXI RANK USING THE SAME ROUTE.	
12.9	2206YH2206YH00051915 - ULUNDI TO NQUTHU VIA BABANANGO			
	FROM ULUNDI PLAZA TAXI RANK JOIN PRINCESS MAGOGO ROAD AND JOIN R66 SOUTH AND JOIN R68 TO BABANANGO, OFF-LOAD AT BABANANGO TAXI RANK. PROCEED ALONG R68 TO NQUTHU TAXI RANK, OFF-LOAD AND LOAD. RETURN BACK TO ULUNDI PLAZA TAXI RANK USING THE SAME ROUTE.			

		transport Department: Transport		GAZETTE LGKZNG34-2023-NOV
	AND AND A SALES	Province of KwaZulu-Natal		REGION: ALL
1)	Application Nur	nber: APP0165737	2)	Gazette Number: LGKZNG34-2023-NOV
3)	Applicant: K JAI ID NO. 8411255 Association: KF		4)	Applicant Address: P O BOX 131 KRANSKOP 3268
5)	Existing Licence ID NO. 55102406	e Holder: TT JALI 540089	6)	Existing Licence Holder Address: EKHATHA STORE KRANSKOP 3268
7)	Type of applicat	tion: RENEWAL AND NORMAL TRANSFER	8)	Operating Licence Number: LGKZN0403002605
9)	Vehicle Type: M	IINIBUS	10)	1 X 15 (SEATED) + 0 (STANDING)
11)	Region: UMGUN	IGUNDLOVU		
12.1	1 2207KA22027Q10054167 - KRANSKOP TO STANGER AND RETURN.			
	FROM KRANSKOP TAXI RANK TO ALWYN STREET AND TURN TO MAIN ROAD, FROM MAIN ROAD TURN LEFT R74 PASS MAPHUMALO STRAIGHT TO STANGER AT STANGER R74 TURN RIGHT KINGSHAKA ROAD AND LEFT LINK ROAD FROM LINK ROAD TURN RIGHT TO BALCOMB STREET AND RIGHT TO STANGER TAXI RANK AND RETURN.			
12.2	2 2207KA2207KA00054169 - KRANSKOP TO MAPHUMALO AND RETURN.			
		DP TAXI RANK JOIN ALWYN STREET AND RIGHT MAIN D KWAMAPHUMALO. FROM R74 TURN RIGHT D893 TC		MAIN ROAD TURN LEFT R74 PASS KWAMXHOSA RANK PICK AND TAXI RANK AND RETURN.
12.3	2207KA2206LS1	0054162 - KRANSKOP TO DURBAN AND RETURN:		
	STANGER. FROM ROAD AND TUR	M STANGER JOIN N2 STRAIGHT TO DURBAN FROM N	12 TURN LEFT T BEREA, TURN R	N RIGHT TO MAIN ROAD, AND THEN TURN LEFT TO R74 DOWN TO O M41 AND TURN LEFT TO M4, JOIN M17 FROM M4 TO UMNGENI IGHT TO WARWICK AVENUE ROM M13 BEREA AND THEN JOIN M4
12.4	2207KA2207XJ1	0054164 - KRANSKOP TO EMPANGENI AND RETURN		
	P110, TURN LEF RAIL TAXI RANK	T TO R102, FROM P110 STRAIGHT TO GINGINDLOVU	AND LEFT R66 NK, FROM EMP	THEN TURN LEFT TO P74, FROM P74 TURN LEFT AT KWAJIM TO TO RIGHT R102 AGAIN STRAIGHT TO EMPANGENI, AT EMPANGENI AMGENI RAIL TAXI RANK TURN RIGHT TO TANNER ROAD TO MAIN RIGHT TO EMPANGENI TOP RANK AND RETURN.
12.5	MAIN ROAD AND			K TURN RIGHT ALWYN STREET, FROM ALWYN STREET TURN RIGHT ET TURN LEFT MAIKLAND STREET AND TURN RIGHT SARGEANT
12.6	2202C722068T10	0054174 - KRANSKOP TO PIETERMARITZBURG AND F	RETURN	
	R33 TO LEFT MI		ZBURG ON R33	FROM MAIN ROAD TURN RIGHT R74 AND THEN TURN LEFT AHERNS ROAD, PICK AND DROP NEW HANOVER, MPOLWENI UNTIL TO MASUKWANA TAXI ASSOCIATION AND RETURN.
12.7	2207KA2207KA0	0054178 - KRANSKOP TO NTUNJAMBALI AND RETUR	N.	
	FROM KRANSKO AND DROP AND		I ROAD, TURN L	EFT TO MAIN ROAD STRAIGHT TO D1338 NTUNJAMBILI RANK PICK
12.8	2207KA1205GJ1	0054181 - KRANSKOP TO JOHANNESBURG AND RET	JRN.	
	WEENEN, JOIN			D STRAIGHT TO R74 TURN RIGHT AT R74 PASS GREYTOWN TO 11 JOIN JOE SLOVO STREET TO ANDERSON STREET AND THEN TO

		transport		GAZETTE
9		Department:		LGKZNG34-2023-NOV
4		Transport Province of KwaZulu-Natal		REGION: ALL
1)	Application Nun	1ber: APP0165738	2)	Gazette Number: LGKZNG34-2023-NOV
-,	ID NO. 2020/938	R PRIDE AND JOY PTY LTD 848/07 MONTVILLE TAXI OWNERS ASSOCIATION	4)	Applicant Address: 29 MPANZA STREET LAMONTVILLE DURBAN 4027
	Existing Licence ID NO. 84022454	9 Holder: NA KHOZA 988084	6)	Existing Licence Holder Address: 4034 MPANZA ROAD LAMONTVILLE 4027
7)	Type of applicat	ion: NORMAL TRANSFER	8)	Operating Licence Number: LGKZN1203000976
	Vehicle Type: M		10)	1 X 15 (SEATED) + 0 (STANDING)
11)	Region: NINGIZI	MU 2		
12.1	2202IW2206LS00	053719 - LAMONTVILLE TO DURBAN		
	KULU STREET, C INKOSI ALBERT TURNING RIGHT 2 SAME AS ABO	GWALA STREET, RIGHT INTO HULL ROAD, INTO PENDLEBUF LUTHULI FREEWAY (M4), LEFT INTO MOORE ROAD OFF-RA INTO TOMATO HALL TAXI RANK IN WARWICK AVENUE. VE, WARWICK AVENUE, RIGHT INTO ALICE STREET, RIGHT	RY ROAD MP, ALOI	NGO ROAD, TURN LEFTHULL ROAD, RIGHT KAULA ROAD, LEFT TO), INTO HIMALAYAS ROAD, TURN LEFT INTO THE ON-RAMP TO NG MOORE ROAD, RIGHT INTO WARWICK AVENUE AND PROCEED DELIERS WAY AND PROCEED TO SOLDIERS WAY TAXI RANK. T INTO BAYTERRACE, RIGHT INTO SHEPSTONE STREET, LEFT
	INTO PINE STRE LEFT INTO LEOF TAXI RANK IN W	ÈT, RÌGHT INTO FIELD STREET AND PROCEED TO SOLDIEF OLD STREET, LEFT INTO MARKET ROAD, RIGHT INTO A SE ARWICK AVENUE. RESTRICTION: NO PICKING UP OF PASSE	RYICE RE ENGERS	TAXI RANK. ALONG PINE STREET, RIGHT INTO RUSSELL STREET, IOAD BEHIND ENGLISH MARKET AND PROCEED TO TOMATO HALL ALONG WEST STREET.
	JOIN SOUTH CO RIGHT BEREA R WALNUT ROAD, USING ALTERNA STREET, RIGHT	AST ROAD, OR RIGHT PENDLEBURY ROAD, LEFT TO SOUTI OAD, LEFT WARWICK AVENUE, RIGHT ALICE STREET, RIGH RIGHT INTO PINE STREET, RIGHT INTO FIELD STREET, ANU TIVE ROUTE (1) ABOVE. RETURN JOURNEY. DURBAN TO L INTO WILLIAMS ROAD, LEFT INTO MOORE ROAD, INTO INKO	H COAST IT SOLDII D PROCE AMONTVI DSI ALBE	EITHER ACROSS TO LEICESTER ROAD, RIGHT GRIMSBY ROAD TO I ROAD, LEFT M7, RIGHT SARNIA ROAD, RIGHT UMBILO ROAD, ERS WAY, TURN LEFT TO COMMERCIAL ROAD, RIGHT INTO EED TO SOLDIERS WAY TAXI RANK OR TOMATO HALL TAXI RANK YILLE TOMATO HALL TAXI RANK (WARWICK AVENUE) WEST ERT LUTHULU FREEWAY (M4), LEFT INTO HIMALAYAS ROAD, OFF- AND PROCEED TO LAMONTVILLE USING ROUTE (1) OR (4) IN
12.2	2202IW2202IU00	053720 - LAMONTVILLE TO MEREBANK		
	MHLONGO ROAI AND INTO PEND PENDLEBURY R	D, LEFT INTO HULL ROAD OR RIGHT INTO KAULA ROAD, LEI LEBURY ROAD, TURN LEFT INTO LEICESTER ROAD, LEFT II	T INTO I NTO CRE (ROAD, I	T INTO HADEBE STREET, RIGHT INTO MBHELE STREET AND JOING KULU STREET, LEFT INTO GWALA STREET, RIGHT INTO HULL ROAD EWE ROAD, DROP OFF AND BACK TO LEICESTER ROAD, LEFT INTO LEFT INTO LEICESTER, RIGHT INTO GRIMSBY ROAD, RIGHT INTO \ST ROAD.
	INTO MOORE RO	EY - DURBAN TO LAMONTVILLE TAMATO HALL TAXI RANK (DAD, INTO INKOSI ALBERT LUTHULI FREEWAY (M4), LEFT IN OAD, INTO HULL ROAD AND PROCEED TO LAMONTVILLE O	TO HIMA	CK AVENUE) WEST STREET, RIGHT INTO WILLIAMS ROAD, LEFT ALAYAS ROAD, OFF RAMP, RIGHT INTO HIMALAYAS ROAD, INTO /ERSE
	SOLDIERS WAY,	RIGHT INTO PINE STREET, LEFT INTO BROAD STREET, RIG	HT INTO	SMITH STREET INTO INKOSI ALBERT LUTHULI FREEWAY (M4)
	FIELD STREET, I LUTHULI (M4), LI LAMONTVILLE.	LEFT INTO LEOPOLD STREET, LEFT INTO MARKET ROAD, IN EFT INTO HIMALAYAS ROAD, OFF-RAMP RIGHT INTO HIMAL	ITO WILL AYA ROA	LIAMS ROAD, LEFT INTO MOORE ROAD, INTO INKOSI ALBERT AD, PENDLEBURY ROAD, INTO HULL ROAD AND PROCEED TO
12.3	2206LS2202IW00	053721 - SOLDIER'S WAY TAXI RANK TO LAMONTVILLE.		
	(M4) FIELD STRE LUTHULI (M4) LE	ET, LEFT INTO LEOPOLD STREET, LEFT INTO MARKET ROA	AD, INTO	HT INTO SMITH STREET INTO INKOSI ALBERT LUTHULI FREEWAY WILLIAMS ROAD, LEFT INTO MOORE ROAD INTO INKOSI ALBERT D, PENDLEBURY ROAD INTO HULL ROAD AND PROCEED TO

		transport Department: Transport Province of KwaZulu-Natal		GAZETTE LGKZNG34-2023-NOV REGION: ALL
1)	Application Nun	1ber: APP0165757	2)	Gazette Number: LGKZNG34-2023-NOV
3)	Applicant: MSM ID NO. 76122054 Association: OS		4)	Applicant Address: P.O BOX 50363 OSIZWENI 2952
5)	Existing Licence ID NO. 63111202	e Holder: IN NKOSI 42081	6)	Existing Licence Holder Address: P O BOX 12003 DICKS HAIULT
7)		ion: NORMAL TRANSFER	8)	2952 Operating Licence Number: LGKZN0103000193
9)	Vehicle Type: M Region: AMAJUI		10)	1 X 15 (SEATED) + 0 (STANDING)
11) 12.1		047390 - KHUZANI TAXI RANK TO NEWCASTLE (TERI	MINUS STREET	TAXI BANK) ALTERNATIVE
	FROM KHUZANI	TAXI RANK IN OSIZWENI OSIZ 7 STREET, TURN RIGH	HT INTO OSIZ 8	STREET, TURN LEFT INTO OSIZ5 STREET, TURN RIGHT INTO OSIZ 2
		LEFT INTO P296 STREET, TURN LEFT INTO MR483, T ET, RIGHT INTO VOORTREKKER STREET, RIGHT INT		N11 ROAD, TURN RIGHT INTO ALLEN STREET, TURN LEFT INTO IREET TAXI RANK NEWCASTLE AND RETURN.
12.2	2100F521005B10	047394 - NEWCASTLE TO NONGOMA		
		TLE TAXI RANK, LEFT KIRKLAND, RIGHT ALLEN STRE RANK AND RETURN.	EET, LEFT N11, F	RIGHT MR483, RIGHT R34 LEFT R33 ONTO R69 RIGHT INTO R618 TO
12.3		0047397 - NEWCASTLE TO DUMBE		
		TLE TAXI RANK, LEFT KIRKLAND RIGHT ALLEN LEFT	N11 LEFT MR48	3 RIGHT R34 LEFT R33 RIGHT DUMBE TAXI RANK IN
12.4		PAULPIETERSBURG AND RETURN. 2100F521004R10047398 - NEWCASTLE TO VRYHEID		
		FROM NEWCASTLE TAXI RANK, LEFT INTO KIRKLAND RIGHT ALLEN STREET LEFT MR483 RIGHT R34 LEFT R33 LEFT TO R33 VRYHEID TAXI RANK AND		
	RETURN.			
12.5		1047399 - NEWCASTLE TO DURBAN		LEFT N3, LEFT INTO ALICE STREET LEFT INTO ALBERT STREET
	RIGHT TO UMGE	NI ROAD DURBAN TAXI RANK AND RETURN.		LEFT N3, LEFT INTO ALIGE STREET LEFT INTO ALBERT STREET
12.6		0189241 - NEWCASTLE TO DUNDEE		
12.7		TLE TAXI RANK, LEFT KIRKLAND, RIGHT ALLEN STRE 047417 - GROOTGELUK SCHOOL TO NEWCASTLE (T		LEFT R621 LEFT R68 TO DUNDEE TAXI RANK AND RETURN
	FROM GROOTG	ELUK SCHOOL, TURN LEFT ONTO P209 ROAD, ONTO	P296 STREET;	TURN LEFT INTO MR483, LEFT INTO N11 ROAD, RIGHT INTO ALLEN T TO TERMINUS STREET TAXI RANK NEWCASTLE AND RETURN.
12.8	2100F57100LX10	047419 - OSIZWENI TO MADADENI		
12.9		I TOWNSHIP ALL UNITS TO MADADENI TOWNSHIP A 0047420 - OSIZWENI TOP RANK P209 TO NEWCASTLE		
12.9				T INTO N11 ROAD, RIGHT INTO ALLEN STREET, INTO KIRKLAND
	STREET, RIGHT	INTO VOORTREKKER STREET, RIGHT TO TERMINUS	STREET TAXI F	RANK NEWCASTLE AND RETURN.
12.10		0047421 - OSIZWENI HIGH SCHOOL OE27 TO NEWCA		
-	WESSELS STRE STREET TAXI RA	ET, TURN RIGHT INTO HARDWICK STREET, LEFT INT NK NEWCASTLE AND RETURN.		D P296, TURN LEFT INTO MR483, TURN RIGHT INTO ALBERT STREET, RIGHT INTO VOORTREKKER STREET TO TERMINUS
12.11	FROM NEWCAS	HEN TURNS LEFT INTO ALICE STREET THEN TURNS		O ALLEN STREET THEN TURNS RIGHT INTO N11 THEN TURNS ERT STREET THEN TURNS RIGHT INTO UMGENI ROAD DURBAN
12.12	TAXI RANK AND 2202BQ22076I10	RETURN. 189247 - NEWCASTLE TO NONGOMA		
	FROM NEWCAS	TLE TAXI RANK TURN LEFT INTO KIRKLAND THEN TU 183 THEN TURNS RIGHT INTO R34 THEN TURNS LEF		O ALLEN STREET THEN TURNS LEFT INTO N11 THEN TURNS IN ONTO R69 THEN TURNS RIGHT INTO R618 TO NONGOMA TAXI
12.13		189248 - NEWCASTLE TO PAULPIETERSBURG		
				O ALLEN THEN TURNS LEFT INTO N11 THEN TURN LEFT INTO
12.14		RN RIGHT INTO R34 THEN TURN LEFT INTO R33 THE 0189245 - NEWCASTLE TO NQUTHU	I URN RIGHT	INTO DUMBE TAXI RANK IN PAUL PIETERSBURG AND RETURN.
	FROM NEWCAS	TLE TAXI RANK TURN LEFT INTO KIRKLAND THEN TU		O ALLEN STREET THEN TURNS LEFT INTO N11 THEN TURNS
12.15		183 THEN TURNS RIGHT INTO R34 ONTO NKANDE R 0189246 - NEWCASTLE TO EMPANGENI	JAD TO NQUTH	J TAXI HANK AND RETURN.
			THEN TURN RI	GHT INTO ALLEN STREET THEN TURN LEFT INTO N11 THEN TURN
10.40	RIGHT INTO MR4	483 THEN TURN RIGHT INTO R34 THEN TO THE TAXI		
12.16		1047400 - NEWCASTLE TO PIETERMARITZBURG TLE TAXI RANK, LEFT KIRKLAND, RIGHT ALLEN STRE		
		ILE TAXI RANK, LEFT KIRKLAND, RIGHT ALLEN STRE BURG TAXI RANK AND RETURN.	, הוטחו אזון,	

ð		transport		GAZETTE	
2		Transport		REGION: ALL	
	ANNE ANNE	Province of KwaZulu-Natal			
1)		nber: APP0165732	2)	Gazette Number: LGKZNG34-2023-NOV	
3)	Applicant: ML K ID NO. 6911200 Association: KV		4)	Applicant Address: C781 ILLOVU ROAD KWA-MASHU DURBAN 4359	
5)	Existing Licenc ID NO. 6203070	e Holder: GB ZULU 856087	6)	Existing Licence Holder Address: 44 STRAWBERRY ROAD NEWLANDS WEST	
				4037	
7)	Vehicle Type: N	tion: NORMAL TRANSFER	8)	Operating Licence Number: LGKZN1403003028 1 X 14 (SEATED) + 0 (STANDING)	
9) 11)	Region: GREAT		10)	TX 14 (SEATED) + 0 (STANDING)	
12.1		00048170 - KWA-MASHU TO PINETOWN			
		DAD, INANDA ROAD, INANDA HIGHWAY, RIGHT INTO THE ROAD (M31),LEFT INTO CROMPTON STREET, RIGHT INT		A M19,LEFT INTO SHEPSTONE ROAD, INTO BEVISS ROAD, RIGHT EET AND PROCEED TO THE TAXI RANK IN HILL STREET.	
12.2	2206UB21004R0	00048164 - FROM KWAMASHU SECTIONS C,D,& B,K & J AN	ND L & M TO	DURBAN	
	2.1 C, D & B:				
	ROAD, INTO INA		AY (N3) ALO	AMANZIMTOTI ROAD, LEFT INTO MALANDELA ROAD, INTO INANDA ING WESTERN FREEWAY (N3), LEFT TO BEREA ROAD NORTH, OLD I, LEFT INTO FIELD TO SOLDIER'S WAY TAXI RANK.	
	ALTERNATIVEL	Υ.			
	FROM COMMER	RCIAL ROAD, RIGHT GARDNER STREET, RIGHT INTO PINE	E STREET IN	ITO WESTERN FREEWAY.	
	ALTERNATIVEL	Υ.			
	MALANDELA RO	DAD, M25, N2, INTO WESTERN FREEWAY (N3).			
	2.2 K & J				
	MKHIWANE RO/ RIGHT INTO N2	AD, RIGHT INTO NYALA ROAD, INTO UNDLONDLO ROAD,	RIGHT INTO	T INTO MPANGELE ROAD, LEFT INTO MCAKA ROAD, LEFT INTO MALANDELA ROAD, INANDA ROAD, INTO INDANDA HIGHWAY, FREEWAY (N3), LEFT TO BEREA ROAD NORTH,INTO OLD DUTCH NTO FIELD, TO SOLDIER'S WAY TAXI RANK.	
	ALTERNATIVEL	Y			
	FROM COMMER	CIAL ROAD, RIGHT INTO GARDNER STREET, RIGHT INTO	O PINE STRE	ET TO WESTERN FREEWAY.	
	ALTERNATIVEL	Υ.			
	MALANDELA RO	DAD, M25, N2, INTO WESTERN FREEWAY (N3).			
	2.3. L & M:				
	MALANDELA RO FREEWAY (N3),	DAD, INTO INANDA ROAD, INTO INANDA HIGHWAY, RIGHT	INTO N2 W	TO ZULU ROAD, LEFT INTO NTOMBELA ROAD, RIGHT INTO ESTERN FREEWAY (N3) EAST BOUND, ALONG TO WESTERN AHT INTO GREY STREET, LEFT INTO COMMERCIAL, LEFT INTO	
	ALTERNATIVEL	Υ.			
	FROM COMMER	CIAL ROAD, RIGHT INTO GARDNER STREET, RIGHT INTO	O PINE STRE	ET TO WESTERN FREEWAY.	
	ALTERNATIVEL	Υ.			
	MALANDELA ROAD, M25, N2, INTO WESTERN FREEWAY (N3).				
	ALTERNATIVEL	Υ.			
	NYALA ROAD, LEFT INTO PHITHI, INTO MDONI ROAD, NYALA, INTO MBONDWE ROAD, RIGHT INTO SIBISI ROAD, INTO MKHWANAZI ROAD, LEFT INTO MAKHATHINI ROAD, LEFT INTO MLANGENI ROAD, LEFT INTO NTOMBELA ROAD INTO INANDA ROAD, INTOINANDA HIGHWAY, RIGHT INTO N2 INTO WESTERN FREEWAY (N3) EAST BOUND, ALONG TO WESTERN FREEWAY (N3), LEFT TO BEREA ROAD NORTH, INTO OLD DUTCH ROAD, ALICE STREE RIGHT INTO GREY STREET, LEFT INTO COMMERCIAL, LEFT INTO FIELD STREET, TO SOLDIER'S WAY TAXI RANK.				
	ALTERNATIVEL	Υ.			
	FROM COMMER	CIAL ROAD, RIGHT INTO GARDNER STREET, RIGHT INTO	O PINE STRE	ET TO WESTERN FREEWAY.	
	ALTERNATIVEL	Υ.			
	MALANDELA ROAD, M25, N2 INTO WESTERN FREEWAY (N3).				

		transport Department: Transport	_	GAZETTE LGKZNG34-2023-NOV
	Automatic State	Province of KwaZulu-Na	atal	REGION: ALL
12.3	2206UW21004R	00048158 - KWA-MASHU TOWNSHIF	P TO DURBAN	
	ALONG THE WE		BEREA ROAD NORTH, INTO OLD DUTCH R	HIGHWAY, RIGHT INTO N2, INTO WESTERN FREEWAY (N3) OAD, ALICE STREET, RIGHT INTO GREY STREET, LEFT
	FROM COMMER	ICIAL ROAD, TURN RIGHT INTO GA	RDNER STREET, RIGHT INTO PINE STREE	T TO WESTERN FREEWAY.
		'S WAY TAXI RANK, TO FIELD STR AD OFF-RAMP, INANDA HIGHWAY,		NNONGATE ROAD, INTO WESTERN FREEWAY (N3), INTO
12.4	2206UW2206UW	/00048169 - KWA-MASHU TO STANO	GER	
	ALONG MALANE	DELA ROAD, RIGHT INTO M25, LEFT		RULAM M41, ALONG THE M41 RIGHT INTO WICK STREET, LEFT 92, PROCEED ALONG R102 TO STANGER DIRECT AND
12.5	2206UW2206M1	00048173 - KWA-MASHU TO POINT		
		M KWA-MASHU TAXI RANK INTO M/ ITO BRICKHILL ROAD, INTO POINT		COAST ROAD, INTO UMGENI ROAD, LEFT INTO ARGYLE
	M25, LEFT INTO	MALANDELA ROAD, INTO KWA-MA	ASHU TAXI RANK.	TREET, INTO ARGYLE ROAD, INTO UMGENI ROAD, INTO
12.6		00048176 - KWA-MASHU TOWNSHII SHU TO CROSSROADS.	P TO KWA-MASHU L & M	
	KWA-MASHU TA	XI RANK TO CROSSROAD VIA MAL		D, RIGHT INTO HLOBANE ROAD, LEFT INTO NDLONDLO TO MALANDELA ROAD (CROSSROAD TAXI RANK).
	10.2 FROM KWA	-MASHU TO M SECTION (NHLUNG)	WANE).	
				O NYALA ROAD LEFT INTO MPUKANE ROAD, RIGHT INTO D M25, INTO BESTER TAXI RANK AND RETURN ALONG THE
	10.3 FROM KWA	-MASHU TO BESTER		
			ALANDELA ROAD, INTO BHEJANE ROAD, LE SS ROAD, TO BESTER RANK AND RETURN	EFT INTO SIBISI ROAD, RIGHT INTO NYALA ROAD, RIGHT ALONG THE SAME ROUTE.
	10.4 FROM KWA	-MASHU TO L SECTION		
			, INTO BHEJANE ROAD, LEFT INTO NYALA F PHITHI ROAD,DIRECT AND RETURN.	ROAD, INTO MBONDWE ROAD, RIGHT INTO INGCEBO
	10.5 FROM KWA	-MASHU TAXI RANK TO N SECTION	N.	
				YALA ROAD, INTO UNDIYAZANA DRIVE, LEFT INTO IBOHLOLOLO DRIVE, AND RETURN ALONG THE SAME
	10.6 KWA-MASH	IU TAXI RANK TO K & J.		
		ROAD, LEFT INTO QOPHAMUTHI F		T INTO MCAKA ROAD, RIGHT INTO MPANGELE ROAD, LEFT INTO NKONJANE ROAD LEFT INTO MALANDELA ROAD,
12.7		00048168 - KWA-MASHU TO PINETO		
	MALANDELA RC	AD, LEFT INTO BHEJANE ROAD, A		/IA BESTER, CROSSROADS DIRECT AND RETURN.ALONG OAD, RIGHT INTO NYALA ROAD, RIGHT INTO BHUNGEZI ER'S TAXI RANK.
	PROCEED TO C	ROSSROADS TAXI RANK.		NTOMBELA ROAD, LEFT INTO MALANDELA ROAD AND
	INTO THE N2, R		INTO ST.JOHN AVENUE, RIGHT INTO OLD M	ALONG MALANDELA ROAD, INTO INANDA ROAD, RIGHT IAIN ROAD (M31), LEFT INTO CROMPTON ROAD, RIGHT
12.8		00048172 - KWA-MASHU TO VERUL		
	R102, ALONG R R102, ALONG R	102, RIĜHT INTO WICKS STREET, L 102, RIGHT INTO NORTHERN DRIVI O BHUNGEZI ROAD, LEFT INTO NY	EFT INTO IRELAND STREET, RIGHT INTO N E, RIGHT INTO PHOENIX HIGHWAY, RIGHT	IRE DRIVE, LEFT INTO PHOENIX HIGHWAY, LEFT INTO MOSS STREET RIGHT INTO WICKS STREET, LEFT INTO INTO INDUSTRIAL PARK ROAD, INTO NTUZUMA ACCESS OCEED TO THE RANK ON MALANDELA ROAD AT KWA-
12.9	2206UW2206UJ0	00048174 - KWA-MASHU TO KWA-M	IASHU B D	
	ROAD, LEFT INT PHEPHELO ROA	O SIKHINDI ROAD, LEFT INTO GIY/ AD, RIGHT INTO MQHINO ROAD, RIG D, INTO SIGWEGWE ROAD, INTO U	A ROAD, RIGHT INTO GHT INTO THABATHA ROAD, RIGHT INTO S	TOTI ROAD, UBUBANE ROAD, LEFT INTO ISIHLABELELO IKHINDI ROAD AND BACK TO ISIHLABELELO ROAD, VIA INK (UMSUNDUZI RANK) AND BACK WITH THE SAME

		transport Department: Transport Province of KwaZulu-Nata	GAZETTE LGKZNG34-2023-NOV REGION: ALL
12.10	2206UW2206UW	00048175 - CROSSROADS TO KWA-MA	SHU
			DELA ROAD, INTO UBUBANE ROAD, RIGHT INTO SIGWEGWE ROAD, LEFT INTO INGOME ROAD, O ROAD AND RETURN BACK ALONG THE SAME ROUTE.
	LUTHULI ROAD,		TION VIA MALANDELA ROAD, RIGHT INTO NTOMBELA ROAD, RIGHT INTO ZULU ROAD, LEFT INTO INTO HLOBANI ROAD, LEFT INTO BHEJANE ROAD INTO KWA-MASHU TAXI RANK (MALANDELA
12.11	1. PASSENGERS 2. ENTRY OR RA BE SUPPLIED TC 3. WITHOUT HAV ACT 22 OF 2000, BE SUPPLIED TC 4. A RANKS, WH RANK, EXCESS' 5. RANK PERMIT AND CITIES AND 6. THE ALLOCAT GOOD FAITH AN CONFLICT DUE ERRORS. IN SUC	NKING ON PRIVATE PROPERTY IS NO D THE BOARD. THE PICKING UP OR SETTING DOWN D THE BOARD. THER ON-STREET OR OFF-STREET, VEHICLES MUST HOLD ELSEWHERE. S OR LETTERS OF AUTHORITY MUST IN PARTICULAR INTER-PROVINCIAL I ION OF ANY ROUTE OR PORTION OF D THAT SUCH ROUTE WILL BE INVALI D THAT SUCH ROUTE WILL BE INVALI	WN ONLY AT DESIGNATED TAXI RANKS OR TAXI STOPS, WHICH SHALL EXCLUDE BUS STOPS. T PERMITED WITHOUT THE WRITTEN PERMISSION OF THE LANDLORD, A COPY OF WHICH MUST WITH OTHER OPERATORS ON A COMMON ROUTE AS CONTEMPLATED BY SECTION 88(2)(B)OF OF PASSENGERS ON SUCH ROUTE IS NOT PERMITTED. A COPY OF SUCH AGREEMENT MUST DNLY THE TAXIS THAT CAN BE ACCOMODATED IN THE DEMARCATED AREA MAY OCCUPY THE BE PRODUCED IN RESPECT OF ALL RANKS IN MUNICIPAL AREA, IN PARTICULAR MAJOR TOWNS VESTINATIONS. A ROUTE IS SUBJECT TO THE CONDITION THAT IT HAS BEEN APPROVED AND ALLOCATED IN D SHOULD IT TRANSPIRE THAT THE ROUTE OR PORTION THEREOF WILL, OR HAS CAUSED D ON INCORRECT OR FALSE INFORMATION SUPPLIED TO THE BOARD OR AS A RESULT OF AN 25 MUST BE RETURNED TO THE BOARD FOR CORRECTION. CLE INSURANCE AS WELL AS PERSONAL LIABILITY INSURANCE.

		transport Department: Transport Province of KwaZulu-Natal		GAZETTE LGKZNG34-2023-NOV REGION: ALL
1)	Application Nun	1ber : APP0165812	2)	Gazette Number: LGKZNG34-2023-NOV
3)	Applicant: ET M ID NO. 71050458 Association: BU	AGCABA 159089 HLEBUYEZA TAXI ASSOCIATION	4)	Applicant Address: PO BOX 160 CATO RIDGE 3680
5)	ID NO. 93070760	∋ Holder: S DLAMINI 665085	6)	Existing Licence Holder Address: P OBOX 150 CATO RIDGE 3680
7)	Type of applicat	ion: RENEWAL AND NORMAL TRANSFER	8)	Operating Licence Number: LGKZN0403002568
9)	Vehicle Type: M	INIBUS	10)	1 X 15 (SEATED) + 0 (STANDING)
11)	Region: UMGUN	IGUNDLOVU		
12.1	2100H32100H300	0053126 - NTUKUSWENI TO CATO RIDGE		
	ROAD RETURN MZOMUNYE ROA DRIVE, TURN LE	TO SIHONQANE DRIVE, TURN RIGHT TO MAKHAND AD, TURN LEFT TO SIHONQANE DRIVE,TURN LEFT	A ROAD, TURN RIG TO MAKATI ROAD NQANE ROAD, TUR	OOL,TURN LEFT MASHAYIBOBU ROAD TO KWAJABULA LION PARK GHT TO MAQATHA ROAD(SIWENI) AND RETURN LEFT TO NCONCOSI PICK UP AND DROP, TURN LEFT TO SIHONQANE RN RIGHT INTO MANQINI ROAD, TURN RIGHT TO M52, TURN RIGHT N.
12.2	22068T22068T00	057758 - UMSUNDUZI TO CAMPERDOWN		
	TO M54 PICK AN KWAXIMBA TAXI	D DROP, TURN LEFT CROSS THE BRIDGE (UMNGE RANK. FROM KWAXIMBA TAXI RANK JOIN M52 (M/	ENI) UNTIL ETHEKI AGAYISA ROAD) P	I PRIMARY SHOOL, TURN LEFT TO MUTHI ROAD (MVWENI) RETURN U STORE, TURN BACK TO D1004, TURN RIGHT INTO M54 UNTIL ICK AND DROP, TURN RIGHT TO EDDIE HAGAN DRIVE, TURN VTO CAMPERDOWN TAXI RANK DIRECT AND RETURN.
12.3	22065Q22068T10	0057749 - UMSUNDUZI TO CATO RIDGE		
	FROM UMSUND RETURN TO M54 UNTIL KWAXIMB	PICK AND DROP, TURN LEFT CROSS THE BRIDGE	S EMKHAMBATHIN E (UMNGENI) UNTI	I PRIMARY SCHOOL, TURN LEFT TO MUTHI ROAD (MVWENI) L ETHEKU STORE, TURN BACK TO D1004, TURN RIGHT INTO M54
	INTO CATO RIDO	GE TAXI RANK DIRECT AND RETURN.	ND DROP, TURN R	IGHT TO EDDIE HAGAN DRIVE, TURN RIGHT R103, TURN RIGHT
12.4	22068T2206RK10	0133276 - NTUKUSWENI TO PINETOWN		
	ROAD RETURN MZOMUNYE ROA TURN LEFT INTO	TO SIHONQANE DRIVE, TURN RIGHT TO MAKHAND AD, TURN LEFT TO SIHONQANE, TURN LEFT TO M/	DA ROAD, TURN RI AKATI ROAD NCON T PICK UP AND DI	HOOL, TURN LEFT MASHAYIBOVU ROAD TO KWAJABULA LION GHT TO MAQATHA ROAD (SIWENI) AND RETURN LEFT TO VCOSI PICK UP AND DROP, TURN LEFT TO SIHONQANE DRIVE, ROP R103, TURN LEFT INTO M3, TURN LEFT INTO M13, TURN LEFT I PINETOWN, DIRECT AND RETURN.
12.5	22068T2206LS10	133277 - UMSUNDUZI TO DURBAN		
	TO M54 PICK AN KWAXIMBA TAXI R103, TURN LEF THEATRE STREI OUTBOUND	D DROP, TURN LEFT CROSS THE BRIDGE (UMNGE RANK, FROM KWAXIMBA TAXI RANK JOIN M52 (M T INTO N3, TURN LEFT INTO MARRY ROAD, TURN ET.	ENI) UNTIL ETHEKI AGAYISA ROAD) P LEFT INTO WEST	MARY SCHOOL, TURN LEFT TO MUTHI ROAD (MVWENI) RETURN J STORE, TURN BACK TO D1004, TURN RIGHT INTO M54 UNTIL ICK AND DROP, TURN RIGHT TO EDDIE HAGAN DRIVE, TURN LEFT STREET, TURN LEFT TO BROOK STREET ENTER THE RANK IN
		SAN DRIVE, TURN LEFT INTO WEST STREET, TURN I SAN DRIVE, TURN LEFT INTO MAGAYISA ROAD EN		STREET ENTER INTO N3, TURN RIGHT INTO R103, TURN RIGHT I MSUNDUZI TAXI RANK (KWAXIMBA).
12.6	22068T22065P10	133278 - UMSUNDUZI TO HAMMERSDALE		
	M54 PICK AND D KWAXIMBA TAXI	ROP, TURN LEFT CROSS THE BRIDGE (UMNGENI) RANK JOIN M52 (MAGAYISA ROAD) PICK AND DRO	UNTIL ETHEKU S DP, TURN RIGHT T	MARY SCHOOL, TURN LEFT TO MUTHI ROAD(MVWENI RETURN TO TORE, TURN BACK TO D1004, TURN RIGHT INTO M54 UNTIL 'O EDDIE HAGAN DRIVE, TURN LEFT R103, ENTER M50, TURN LEFT RIGHTKELLY ROAD ENTER TAXI RANK IN HAMMARSDALE, DIRECT
12.7	2100H32100H300	0053125 - CATO RIDGE TO PIETERMARITZBURG		
	TO ALEN PATON	I AVENUE DROP OFF ONLY ENTER CHIEF ALBERT PIETERMARITZ, TURN RIGHT TO BOSHOFF STREE	LUTHULI TURN RI	P AND DROP TURN RIGHT TO UMLAAS ROAD INTO N3 TURN LEFT GHT INTO LANGA LIBALELE STREET, TURN LEFT RETIEF STREET, DSEEN HAFFEJJEE STREET TURN LEFT HOOSEN HAFFEJEE
	OUTBOUND			
	FROM TAXI RAN	K INTO HAFFWJEE STREET, TURN RIGHT MASUKV I LEFT TO CATO RIDGE TAXI RANK.	VANA ROAD, TURI	N LEFT TO OLD MAIN ROAD, TURN RIGHT INTO N3, TURN LEFT
12.8	2100H321002M10	0053127 - NTUKUSWENI TO PIETERMARITZBURG		
	PARK ROAD RET MZOMUNYE RO/ DRIVE, TURN LE UP AND DROP T RIGHT INTO LAN	FURN TO SIHONQANE DRIVE, TURN RIGHT TO MAH AD, TURN LEFT TO SIHONQANE DRIVE, TURN LEFT FT INTO VONON ROAD, TURN RIGHT TO M52, TUR URN RIGHT TO UMLAAS ROAD INTO N3 TURN LEF	KHANDA ROAD, TU FINTO MAKATI RC N RIGHT PICK UP T TO ALAN PATON F, TURN LEFT TO F	SCHOOL, TURN LEFT MASHAYIBOMVU ROAD TO KWAJABULA LION JRN RIGHT TO MANQATHA ROAD (SIWENI) AND RETURN LEFT TO IAD NCONCOSI PICK UP AND DROP, TURN LEFT TO SIHONQANE AND DROP R103, TURN RIGHT INTO N3 TURN LEFT INTO R603 PICK I AVENUE DROP OFF ONLY ENTER CHIEF ALBERT LUTHULI TURN PIETERMARITZ, TURN RIGHT TO BOSHOFF STREET, TURN RIGHT I RANK DIRECT AND RETURN.



transport

Department: Transport Province of KwaZulu-Natal

GAZETTE LGKZNG34-2023-NOV REGION: ALL

12.9 2100H32100H300053128 - UMSUNDUZI TO PIETERMARITZBURG

FROM UMSUNDUZI (KWAXIMBA) TAXI RANK RIGHT INTO M54 PASS EMKHATHINI PRIMARY SCHOOL, TURN LEFT TO MUTHI ROAD (MVWENI) RETURN TO M54 PICK AND DROP, TURN LEFT CROSS THE BRIDGE (UMNGENI) ETHEKU STORE, TURN BACK TO D1004, TURN RIGHT INTO M54 UNTIL KWAXIMBA TAXI RANK. FROM KWAXIMBA TAXI RANK JOIN M52 (MAGAYISA ROAD) PICK AND DROP, TURN RIGHT TO EDDIE HAGAN DRIVE, TURN RIGHT R103, TURN RIGHT INTO N3 TURN LEFT INTO R603 PICK UP AND DROP TURN RIGHT TO UMLAAD ROAD INTO N3 TURN LEFT ALEN PATON AVENUE DROP OFF ONLY ENTER CHIEF ALBERT LUTHULI TURN RIGHT INTO LANGA LIBALELE STREET, TURN LEFT RETIEF STREET, TURN LFT TO PIETERMARITZ, TURN RIGHT TO BOSHOFF STREET, TURN RIGHT HOSEEN HAFFEJEE TERMINAL NO.1 TAXI RANK DIRECT AND RETURN.

(II) FROM UMSUNDUZI (KWAXIMBA) TAXI RANK, TURN RIGHT TO M52 ENTER THE PICK POINT NO.3 (KWAMDLULI), TURN LEFT NAGLE DAM ROAD (M52) PASS NO.8,NO.7,NO.6,NO.5,NO.4,NO.3,NO.2,NO.1 PICK UP AND DROP, TURNRIGHT TO MBAVA & NAGLE DAM PICK UP DROP AND TURN BACK INTO M52 TO ENTER THE PICK POINT NO.3 (KWAMDLULI), TURN RIGHT CROSS THE BRIDGE STRICTLY NO PICK UP UNTIL R103 PICK UP AND DROP, TURN RIGHT INTO N3 TURN LEFT TO ALEN PATON AVENUE DROP OFF ONLY ENTER CHIEF ALBERT LUTHULI TURN RIGHT INTO LANGA LIBALELEL STREET, TURN LEFT RETIEF STREET, TURN LEFT TO PIETERMARITZ, TURN RIGHT TO BOSHOFF STREET, TURN RIHGT HOSEEN HAFFEJEE STREET, TURN LEFT HOOSEN HAFFEJEE TERMINAL NO.1 TAXI RANK DIRECT AND RETURN.

(III) FROM UMSUNDUZI (KWAXIMBA) TAXI RANK, TURN RIGHT TO M54 ENTER ISITHUMBA PICK POINT NO.1 PASS ISITHUMBA TOUISM, PASS INTONGELA SCHOOL (ISIKHELEKEHLE) JOIN R103 PASS INCHANGA NO PICK UP, ENTER RADHOR, R103 PICK UP AND DROP TURN RIGHT INTO N3 TURN LEFT INTO R603 PICK UP AND DROP TURN RIGHT TO UMLAAS ROAD INTO N3 TURN LEFT TO ALEN PATON AVENUE DROP OFF ONLY ENTER CHIEF ALBERT LUTHULI TURN RIGHT INTO LANGA LIBALELE STREET, TURN LEFT REFF STREET, TURN LEFT TO PIETERMARTZ, TURN RIGHT RIGHT BOSHOFF STREET, TURN RIGHT HOSSEEN HAFFEJJEE STREET, TURN LEFT HOOSEN HAFFEJEE TERMINAL NO.1 TAXI RANK DIRECT AND RETURN.

		transport Department: Transport Province of KwaZulu-Natal		GAZETTE LGKZNG34-2023-NOV REGION: ALL
	Surger Street			
1) 3)	Applicant: SG D ID NO. 56042508		2) 4)	Gazette Number: LGKZNG34-2023-NOV Applicant Address: 01 PALM PLACE WYEBANK 3610
5)	Existing Licenc ID NO. NOT APP	e Holder: NOT APPLICABLE PLICABLE	6)	Existing Licence Holder Address: NOT APPLICABLE
7)	Type of applica	tion: NEW OPERATING LICENCE	8)	Operating Licence Number: LGKZN1503001735
9)	Vehicle Type: N	IINIBUS	10)	1 X 15 (SEATED) + 0 (STANDING)
11)	Region: DURBA	N WEST		
12.1	21004R2206RK0	0048118 - CLERMONT TO DURBAN		
	ROAD, TURN RI ALIWAL STREET UNIVERSITY AV	GHT INTO M13 JOIN N3, WESTERN FREE WAY, TURN RIGH F, TURN LEFT INTO PINE STREET, TURN RIGHT INTO RUSS	IT INTO GF SELL STRE E AND RET	ROAD, TURN LEFT INTO OTTO VOLEK ROAD JOIN STAPLETON REY STREET, TURN LEFT INTO WEST STREET, TURN LEFT INTO ET, TURN LEFT INTO LEOPOLD STREET, JOIN MARKET STREET, URN WITH WARWICK AVENUE, TURN LEFT INTO CANNONGATE
12.2	2206PC21004R0	0048108 - KWADABEKA TO DURBAN		
	JOINING OTTO TURN LEFT INTO INTO LEOPOLD	VOLEK ROAD, JOIN STAPLETON ROAD, JOIN M13, JOIN N3 O WEST STREET, TURN LEFT INTO ALIWAL STREET, TURN STREET, TO CITY MARKET, UNIVERSITY AVENUE TURN RI LEFT INTO CANNONGATE ROAD ALONG N3 OFF RAMP ANI	TURN RIG	DAD, TURN RIGHT INTO 3RD AVENUE JOIN DINKELMAN ROAD, HT INTO WESTERN FREEWAY, TURN RIGHT INTO GREY STREET O PINE STREET, TURN RIGHT INTO RUSSEL STREET, TURN LEFT RANK NO. 231 WARWICK AVENUE AND RETURN WITH WARWICK HE SAME ROUTE IN THE OPPOSITE DIRECTION AND PROCEED TO
12.3	GENERAL CONI 1).PASSENGER: 2) ON THE INBO AVENUE TAXI R 3) ON THE TRIP 4) ENTRY OR RA MUST BE SUPPI 5) WITHOUT HA ACT 2000, THE I 6) AT RANKS, W RANK, EXCESS 7)RANK PERMIT TOWNS AND CI 8) THE ALLOCA' GOOD FAITH AN CONFLICT DUE ERROR.IN SUCI	UND TRIP TO DURBAN, NO PASSENGERS MAY BE PICKED ANK NO.231 TO MOLWENI WYEBANK, NO PASSENGERS MAY BE SET D ANKING ON PRIVATE PROPERTY IS NOT PERMITTED WITH LIED TO THE BOARD. VING ENTERED INTO AN AGREEMENT WITH OTHER OPER. PICKING UP OR SETTING OF PASSENGERS ON SUCH AGR HETHER ON-STREET OR OFF-STREET, ONLY THE TAXIS T VEHICLES MUST HOLD ELSEWHERE. S OR LETTERS OF AUTHORITY MUST BE PRODUCED IN R TIES AND IN PARTICULAR INTER-PROVINCIAL DESTINATIO TION OF ANY ROUTE OR PORTION OF ROUTE IS SUBJECT JO THAT SUCH ROUTE WILL BE INVALID SHOULD IT TRANS	DUPEN RO DOWN UNT IOUT THE EEMENT N HAT CAN HAT CAN SPIRE THA DO THE C SPIRE THA ED TO THE ED TO THE	WRITTEN PERMISSION OF THE LANDLORD, A COPY OF WHICH A COMMON ROUTE, AS CONTEMPLATED BY SECTION 88(2) OF AUST BE SUPPLIED TO THE BOARD. BE ACCOMADATED IN THE DEMARCATED AREA MAY OCCUPY THE OF ALL RANKS IN MUNICIPAL AREAS, IN PARTICULAR MAJOR ONDITION THAT IT HAS BEEN APPROVED AND ALLOCATED IN T THE ROUTE OR PORTION THERE OF WILL, OR HAS CAUSED NFORMATION SUPPLIED TO THE BOARD OR AS RESULT OF AN E BOARD FOR CORRECTION.
12.4	FROM KWADAB ROAD, JOIN OT LEFT INTO WES LEOPOLD STRE WARWICK AVEN	TO VOLEK ROAD, JOIN STAPLETON ROAD, TURN LEFT TO T STREET, TURN LEFT INTO ALIWAL STREET, TURN LEFT ET, TURN RIGHT INTO CITY MARKET, UNIVERSITY AVENU	M13, JOIN INTO PINE E, TURN R	NORTH ROAD, TURN RIGHT INTO 3RD AVENUE, JOIN DINKLEMAN N3, WESTERN FREE WAY, TURN RIGHT INTO GREY STREET, TURN : STREET, TURN RIGHT INTO RUSSEL STREET, TURN LEFT INTO IGHT INTO RANK NO. 231 WARWICK AVENUE AND RETURN WITH ND USING THE SAME ROUTE IN THE OPPOSITE DIRECTION AND
12.5	2206PC2206LS0	0050243 - KK HOSTEL TO DURBAN		
	STAPLETON RC STREET, TURN TO CITY MARKE	AD, TURN RIGHT INTO M13 JOIN N3, TURN RIGHT INTO WE LEFT INTO AILWAL STREET, TURN LEFT INTO PINE STREE	ESTERN F T, TURN F / WARWIC	ET JOIN DINKELMAN ROAD JOIN OTTO VOLEK ROAD, JOIN REEWAY, TURN RIGHT INTO GREY STREET, TURN LEFT INTO WEST IGHT INTO RUSSEL STREET, TURN LEFT INTO LEOPOLD STREET, K AVENUE AND RETURN WITH WARWICK AVENUE TURNING LEFT DCEEDING TO KK HOSTEL TAXI RANK.
12.6	2206PC2206RK0	00050246 - KK HOSTEL TO PINETOWN		
	TURN RIGHT IN HILL STREET IN INTO LAUTH ST	TO CROMPTON STREET, TURN RIGHT INTO UNION LANE, TO HILL STREET TAXI RANK AND RETURN WITH HILL STR	TURN LÉF EET, TURN INTO SHEF	OIN DINKELMAN ROAD, TURN RIGHT INTO SHEPSTONE ROAD, T INTO GLENUGIE ROAD, JOIN MOODIE STREET, TURN LEFT INTO I LEFT INTO MOODIE STREET, JOIN GLENUGIE ROAD, TURN RIGHT SSTONE ROAD, TURN RIGHT INTO DINKELMAN ROAD, TURN RIGHT TAXI RANK.
12.7	21004R2206RK0	0048119 - CLERMONT TO PINETOWN		
				ROAD JOIN SHEPSTONE ROAD, TURN RIGHT INTO CROMPTON IOODIE STREET, TURN RIGHT INTO HILL STREET INTO HILL STREET
	RETURN			
				N RIGHT INTO LAUTH STREET, TURN LEFT INTO CROMPTON IT ROAD TURN RIGHT INTO NORTH ROAD TO CLERMONT TAXI

		transport		GAZETTE
		Department:		LGKZNG34-2023-NOV
		Transport		
	ANNUAR ANNI	Province of KwaZulu-Natal		REGION: ALL
12.8	21004R2206P90	0048120 - CLERMONT TO WESTMEAD		
	TURN RIGHT IN TRAFFORD ROA	TO LAUGHT STREET, TURN LEFT INTO GL	AD JOIN POSSELT ROAD JOIN SHEPSTONE RO ENUGIE ROAD, TURN LEFT INTO OLD MAIN RO NTO MAHOGANY ROAD A TO A DESIGNATED T.	AD, JOIN RICHMOND ROAD, TURN RIGHT INTO
	STREET, TURN	RIGHT INTO LAUTH STREET, TURN LEFT I	ONT ROAD JOIN POSSELT ROAD JOIN SHEPST(NTO GLENUGIE ROAD, TURN RIGHT INTO OLD MONZA TO A DESIGNATED TAXI STOP AND RE	MAIN ROAD JOIN RICHMOND ROAD, TURN
	TURN RIGHT IN ALEXANDER RC	TO LAUTH STREET, TURN LEFT INTO GLE DAD, TURN LEFT TO MALCOLM ROAD, TUF	NUGIE ROAD TURN RIGHT INTO OLD MAIN ROA	TO CLARK ROAD, TURN LEFT INTO ALEXANDER
12.9	2206PC2206RK0	00050236 - KWADABEKA A TO PINETOWN		
	TURN RIGHT IN JOINING MOODI STREET JOIN G	TO SHEPSTONE ROAD, TURN RIGHT INTO IE STREET, TURN LEFT INTO HILL STREET LENUGIE ROAD TURN RIGHT INTO LAUTH	URN LEFT INTO NORTH ROAD, TURN LEFT INT CROMPTON STREET, TURN RIGHT INTO UNIC T, INTO HILL STREET TAXI RANK AND RETURN I STREET, TURN LEFT INTO CROMPTON STREE ROAD, AND PROCEED TO KWA-DABEKA A TAX	N LANE, TURN LEFT INTO GLENUGIE ROAD WITH HILL STREET, TURN LEFT INTO MOODIE T, TURN LEFT INTO SHEPSTONE ROAD TURN
12.10	2206PC2206RK0	00050238 - KWADABEKA D TO PINETOWN		
	ROAD, TURN RI ROAD JOIN MOO STREET JOIN G	GHT INTO SHEPSTONE ROAD, TURN RIGH DDIE STREET, TURN RIGHT INTO HILL STF LENUGIE ROAD, TURN RIGHT INTO LAUTH	IT INTO CROMPTON STREET, TURN RIGHT INT REET, INTO HILL TAXI RANK AND RETURN WITH	I HILL STREET, TURN LEFT INTO MOODIE ET, TURN LEFT INTO SHEPSTONE ROAD, TURN
12.11	2206PC2206RK0	00050247 - KK HOSTEL TO WESTMEAD		
	TURN LEFT INTO RICHMOND ROA	O CROMPTON STREET, TURN RIGHT INTO) LAUTH STREET, TURN LEFT INTO GLENUGIE F, JOIN GOODWOOD ROAD, TURN LEFT INTO N	N ROAD, TURN RIGHT INTO SHEPSTONE ROAD, ROAD, TURN RIGHT INTO OLD MAIN ROAD, IAHOGANY ROAD TO A DESIGNATED TAXI STOP
	ROAD, TURN RI GLENUGIE ROA	GHT INTO SHEPSTONE ROAD, TURN RIGH	RN RIGHT INTO 12TH STREET JOIN DINKELMAN IT INTO CROMPTON STREET, TURN RIGHT INT CHMOND ROAD, TURN RIGHT INTO TRAFFORD IG THE SAME ROUTE TO KK TAXI RANK.	O LAUGHT STREET, TURN LEFT INTO
	ROAD, TURN RI ROAD, TURN RI INTO CIRCUIT R	GHT INTO SHEPSTONE ROAD, TURN RIGH GHT INTO OLD MAIN ROAD, RICHMOND R	OAD, TURN RIGHT INTO ALEXANDER ROAD, TU	O LAUGHT ROAD, TURN LEFT INTO GLENUGIE

		transport Department:		GAZETTE LGKZNG34-2023-NOV	
Ę		Transport Province of KwaZulu-Natal		REGION: ALL	
1)	Application Nur	mber: APP0165842	2)	Gazette Number: LGKZNG34-2023-NOV	
3)	Applicant: TBP ID NO. 6401180		4)	Applicant Address: 120142KWA MPANDE LOCATION	
		VARTKOP TAXI ASSOCIATION			
				PIETERMARITZBURG 3201	
5)	Existing Licenc ID NO. NOT APP	e Holder: NOT APPLICABLE PLICABLE	6)	Existing Licence Holder Address: NOT APPLICABLE	
7)	Type of applica	tion: NEW OPERATING LICENCE	8)	Operating Licence Number: LGKZN0403002512	
9)	Vehicle Type: M Region: UMGUN		10)	1 X 9-16 (SEATED) + 0 (STANDING)	
11) 12.1		/00051170 - ZWARTKOP TAXI ASSOCIATION.			
12.1		ESHE TO RETIEF STREET TERMINAL.			
			ZM109, INTO M	R139, INTO SWEETWATERS ROAD, INTO SWARTKOP ROAD, INTO	
	MAYORS WALK (M80), INTO AND ALONG BERG STREET TO THE RANK AT THE CORNER OF RETIEF AND BERG STREET.				
		EF STREET TERMINAL TO GUBESHE			
	LEFT INTO VICT SWEETWATERS	ORIA ROAD WHICH BECOMES WINSTON ROAD AND S ROAD (M80), INTO M139, INTO ZM109, INTO P399 AN	RIGHT INTO MA	T STREET, LEFT INTO BOOM STREET, RIGHT INTO RETIEF STREET, YORS WALK WHICH BECOMES SWARTKOP ROAD AND INTO 9 GUBESHE TERMINUS.	
12.2		0051191 - HILTON COLLEGE TO PIETERMARITZBURG			
	FROM HILTON COLLEGE INTO MR139, INTO HILTON (QUARRY SHOPPING CENTRE), RETURN TO N3 INTERSECTION AND RIGHT INTO N3, INTO DUNCAN MCKENZIE, AND INTO HYSLOP ROAD, INTO COMMERCIAL ROAD AND LEFT INTO LONGMARKET STREET AND LEFT INTO FREEDOM SQUARE(NEW TAXI RANK).				
				NTO BOSHOFF STREET, INTO CHATTERTON ROAD, INTO THE N3, D HILTON COLLEGE; AS PER THE FORWARD ROUTE IN REVERSE;	
	FROM CITY TEF RETURN TO HIL	RMINAL (FREEDOM SQUARE), RIGHT INTO CHURCH TON AND PROCEED TO HILTON COLLEGE AS PER T	STREET, AND L HE FORWARD R	EFT INTO N3, INTO HILTON (QUARRY SHOPPING CENTRE), OUTE IN REVERSE.	
12.3	22068822068T00	0051192 - ZAYEKA TO PIETERMARITZBURG			
	FROM ZAYEKA- INTO MAYORS V	BHEKIZIZWE SCHOOL (D1132), INTO AND ALONG P39 WALK (M80), INTO AND ALONG BERG STREET TO TH	99 INTO ZM109, I E RANK AT THE	NTO MR139, INTO SWEETWATERS ROAD, INTO SWARTKOP ROAD, CORNER OF RETIEF AND BERG STREET	
	VICTORIA ROAD		O MAYORS WAL	EFT INTO BOOM STREET, RIGHT INTO RETIEF STREET, LEFT INTO K WHICH BECOMES SWARTKOP ROAD AND INTO SWEETWATERS ZIZWE SCHOOL (D1132).	
12.4	22068T22068T0	0051193 - 4.1 FROM BHOBHONOMA (D1130) TO PIETE	RMARITZBURGI	H, RETIEF STREET TERMINAL.	
		M BHOBHONOMA, INTO AND ALONG P399 INTO ZM10 (M80), INTO AND ALONG BERG STREET TO THE RAM		INTO SWEETWATERS ROAD, INTO SWARTKOP ROAD, INTO NER OF RETIEF AND BERG STREET.	
	4.2 FROM RETIE	EF STREET TERMINAL TO BHOBHONOMA (D1130).			
	LEFT INTO VICT		RIGHT INTO MA	T STREET, LEFT INTO BOOM STREET, RIGHT INTO RETIEF STREET, YORS WALK WHICH BECOMES SWARTKOP ROAD AND INTO BHOBHONOMA.	
12.5	22068T238N1W0	00051194 - 5.1 FROM EZIBONIVINI TO RETIEF STREET	TERMINAL.		
		M EZIBONIVINI, INTO AND ALONG P399 INTO ZM109, I TO AND ALONG BERG STREET TO THE RANK AT THE		O SWEETWATERS ROAD, INTO SWARTKOP ROAD, INTO MAYORS ETIEF AND BERG STREET.	
	5.2 FROM RETIE	EF STREET TERMINAL TO EZIBONIVINI (P142).			
	LEFT INTO VICT		RIGHT INTO MA	T STREET, LEFT INTO BOOM STREET, RIGHT INTO RETIEF STREET, YORS WALK WHICH BECOMES SWARTKOP ROAD AND INTO EZIBONIVINI.	
12.6	22068T22068T0	0051197 - 6.1. FROM MBUTSHANA (A3683) TO HILTON	HOTEL.		
	INBOUND: FROM	M MBUTSHANA, INTO P139 AND PROCED TO HILTON	HOTEL DIRECT.		
	6.2. FROM HILT	ON HOTEL TO MBUTSHANA (A3683).			
		OM HILTON HOTEL, INTO P 139 AND PROCEED TO M			
12.7		00051200 - 7.1. FROM GUBESHE TERMINUS TO SOMM		, , , , , , , , , , , , , , , , , , ,	
		M GUBESHE TERMINUS, INTO MR139, INTO HILTON, I EDERBURGH ROAD WHICH BECOMES MAIN ROAD, II		AREL ORHTMANN ROAD, INTO DISTRICT ROAD, INTO WILSON TREET AND PROCEED TO SOMME STREET RANK.	
	7.2. FROM SOM	ME STREET RANK TO GUBESHE.			
	OUTBOUND: FROM SOMME STREET RANK, INTO MAIN ROAD WHICH BECOMES ZEEDERBURGH, INTO WILSON ROAD, DISTRICT ROAD, INTO CAREL OHRTMANN ROAD, INTO P367 INTO M139 AND PROCEED TO GUBESHE TERMINUS.				



transport

Department: Transport **Province of KwaZulu-Natal**

GAZETTE LGKZNG34-2023-NOV REGION: ALL

12.8 22068T238N1W00051202 - MBUTSHANA TO RETIEF STREET (PIETERMARITZBURG)

FROM MBUTSHANA, INTO AND ALONG P399 INTO ZM109, INTO MR139, INTO SWEETWATERS ROAD, INTO SWARTKOP ROAD, INTO MAYORS WALK (M80), INTO AND ALONG BERG STREET TO THE RANK AT THE CORNER OF RETIEF AND BERG STREET.

OUTBOUND

FROM RETIEF STREET TERMINAL INTO BERG STREET, LEFT INTO EAST STREET, LEFT INTO BOOM STREET, RIGHT INTO RETIEF STREET, LEFT INTO VICTORIA ROAD WHICH BECOMES WINSTON ROAD AND RIGHT INTO MAYORS WALK WHICH BECOMES SWARTKOP ROAD AND INTO SWEETWATERS ROAD (M80), INTO M139, INTO ZM109, INTO P399 AND PROCEED TO MBUTSHANA.

	transport Department: Transport Province of KwaZulu-Natal		GAZETTE LGKZNG34-2023-NOV REGION: ALL
1)	Application Number: APP0165859	2)	Gazette Number: LGKZNG34-2023-NOV
3)	Applicant: BA ZUMA ID NO. 4401065367084 Association: MIDLANDS TAXI ASSOCIATION	4)	Applicant Address: PO BOX 178 MERRIVALE
5)	Existing Licence Holder: NOT APPLICABLE ID NO. NOT APPLICABLE	6)	3291 Existing Licence Holder Address: NOT APPLICABLE
7)	Type of application: NEW OPERATING LICENCE	8)	Operating Licence Number: NOTAVAILABLE
9)	Vehicle Type: MINIBUS	10)	1 X 15 (SEATED) + 0 (STANDING)
11)	Region: UMGUNGUNDLOVU	10)	
, 12.1	22068322068T10051237 - MPOPHOMENI TO PIETERMARITZBURG		
	FROM MPOPHOMENI TAXI RANK PROCEED INTO MANDELA HIGHWAY RIGHT TO JOIN (N3) FREEWAY (EAST BOUND) AND THEN OPERATE A	', TURN RIGHT S PER ROUTE	INTO (R617) BOSTON ROAD AND THEN PROCEED TILL TURN (2) TO MASUKWANE TAXI RANK IN PIETERMARITZBURG.
	FROM MASUKWANE TAXI RANK, TURN LEFT INTO (M70) CHURCH STR TILL HOWICK AND UNDERBERG OFF RAMP, AT THE STOP SIGN, TURN ROUTE BACK TO MPOPHOMENI.	REET, TURN LE N LEFT INTO (F	FT TO JOIN (N3) FREEWAY (WEST BOUND) AND THEN PROCEED 617) BOSTON ROAD AND THEN OPERATE AS PER FORWARD
	NB: RESTRICTED FROM PICKING UP ON FORWARD ROUTE BETWEEN BOSHOFF STREET, ONLY PICK UP MPOPHOMENI AND INTENDED PAS CHARGE, BUT PASSENGERS TO BE DROPPED OFF ALONG THE ROUT	SENGERS ON	LY AND CONVEY THEM TO MASUKWANE TAXI RANK FREE OF
12.2	22068A22068300051236 - HOWICK TO MPOPHOMENI		
	FROM APPROVED TAXI RANK IN HOWICK, SOMME STREET TURN RIGHT INTO HARVARD STREET, TURN RIGHT INTO R103 MAIN STREET AND THEN PASS THE FOLLOWING LOCATIONS SARMCOL, MIDLANDS HOSPITAL (ENKAMBINI), GREENFIELD, ESOKENI AND THEN PROCEED INTO ZEEDERBERG ROAD, TURN RIGHT AT TRAFFIC LIGHTS AT MERRIVALE SHELL SERVICE STATION, TURN RIGHT INTO R617 BOSTON ROAD AND THEN PASS SATAN STORES, TUMBLE ROAD, EMAKANINI, N.P.B. AND THEN TURN RIGHT INTO MANDELA HIGHWAY, TURN RIGHT INTO TAMBO ROAD, TURN LEFT INTO CHRIS HANI HIGHWAY THEN TURN LEFT INTO MHLONGO ROAD AT ST. ANNE TRANSITS TAXI RANK, TURN RIGHT INTO MANDELA HIGHWAY THEN PASS MPOPHOMENI TAXI RANK PROCEED ALONG THE SAME ROAD TILL PASS TRANSITS TAXI RANK AT ANGLICAN CHURCH THEN PROCEED TO EBUMNANDINI, MPOPHOMENI CEMENTARY AND WARD 8 (EMASHINGENI).		
	FROM WARD 8 (EMASHINGENI), MPOPHOMENI CEMENTARY AND EBU RANK AND EMHLANGENI THEN TURN RIGHT INTO (R617) BOSTON RO THEN TURN LEFT INTO MORLING STREET, TURN RIGHT INTO SOMME STREET AND THEN TURN LEFT INTO MAIN STREET PASS HALFWAY T LEFT INTO GREENDALE SHOPPING CENTRE AND THEN RETURN ALO INTO MARE STREET, TURN RIGHT INTO KARKLOOF ROAD AND PROC TURN INTO SOMME STREET TAXI RANK.	AD AND THEN STREET TAXI OYOTA, MINI N NG MAIN STRE	FOLLOW FORWARD ROUTE TILL CROSS UMNGENI BRIDGE AND RANK THEN PROCEED STRAIGHT CROSS HARVARD STREET, BELL MARKET, ROMAN CATHOLIC CHURCH, SUNFIELD AND THEN TURN IET TILL TURN LEFT INTO GUSH AVE AT MINI MARKET, TURN RIGHT
12.3	22068A22068G00051239 - HOWICK TO MOUNT WEST.		
	FROM BELL STREET TAXI RANK, TURN LEFT INTO (R103) MAIN STREE SERVICE STATION.	ET AND THEN C	PPERATE AS PER FORWARD ROUTE BACK TO MOUNT WEST BP
	RETURN ROUTE: FROM MOUNT WEST BP SERVICE STATION PROCEE ARLINGTON SAWMILL, AND THEN PROCEED INTO (P165) CURRY POS LODGE, MULBERRY HILL GUEST HOUSE, FAIR FIELD TURN OFF, OLD (R103) MAIN STREET PROCEED TILL TURN RIGHT INTO SOMME STRE OPPOSITE HOWICK FALLS GARAGE.	T ROAD PASS HALLIWEL HO	BALGOWAN TURN OFF CURRY'S POST STORE, CURRY'S POST TEL, GROUNDCOVER, D369, D287 AND THEN TURN LEFT INTO
	NB: NO RESTRICTION FROM PICKING UP AND SETTING DOWN ON FO OFF ALONG THE ROUTE ONLY AT TAXI STOPS DESIGNATED BY THE I		
12.4	22068A22068T10051238 - HOWICK TO HILTON COLLEGE		
	FROM SOMME STREET TAXI RANK IN HOWICK TURN RIGHT INTO HAF ROUTE (2) TILL CEDARA INTERCHANGE AND TURN INTO (R103) OLD F CENTRE AND PROCEED TILL HILTON COLLEGE MAIN ENTRANCE.		
12.5	FROM HILTON COLLEGE (MAIN ENTRANCE) PROCEED ALONG (M80) H LEFT TO JOIN (N3) FREEWAY (WEST BOUND) AND THE PROCEED TILL ZEERDERBERG ROAD AND THEN OPERATE AS PER FORWARD ROUT RIGHT INTO SOMME STREET TAXI RANK AND THEN OPERATE AS PEF 22068A22068A00051242 - HOWICK TO DARGLE OLD POLICE STATION	L HOWICK AND TE TILL CROSS R RETURN ROU) UNDERBERG OFF RAMP AT THE STOP SIGN TURN RIGHT INTO UMNGENI BRIDGE AND TURN LEFT INTO MORLING STREET, TURN
	FROM SOMME STREET TAXI RANK PROCEED STRAIGHT CROSS BELL PER FORWARD ROUTE BACK TO DARGLE OLD POLICE STATION (KAN		TURN LEFT INTO (R103) MAIN STREET AND THEN OPERATE AS
	RETURN ROUTE: FROM DARGLE OLD POLICE STATION OPERATE ALC ENTRANCE TO (D666), FINCHLY NURSEY, SALGADES FARM, (D17), DA AND THEN TURN RIGHT INTO (R103) PASS LIONS RIVER CATTLE SALE AND TURN LEFT INTO (R103) MAIN STREET PASS TWEEDIE STORE, P MARKET, TOYOTA HALFWAY AND THEN TURN RIGHT INTO SOMME ST	NGLÈ SUPPLY E YARD, THOK ALLET LINK, LE	STORE, LIONS RIVER POLO GROUND, HEBRON HAVEN TURN OFF ANS STORE, LIONS RIVER CEMENTERY, MANDELA MANUMENT MAC TIMBERS, SUNFIELD, ROMAN CATHOLIC CHURCH, MINI

		transport Department: Transport Province of KwaZulu-Natal		GAZETTE LGKZNG34-2023-NOV REGION: ALL
1)	Application Nun	nber: APP0165716	2)	Gazette Number: LGKZNG34-2023-NOV
3)	Applicant: NP P ID NO. 73040954 Association: IM		4)	Applicant Address: 779 UNIT 14 IMBALI UNIT 14 PMB 3201
5)	Existing Licence ID NO. 62031559	e Holder: MO NDLOVU 324081	6)	Existing Licence Holder Address: IMBALI TOWNSHIP IMBALI UNIT 14 PIETERMARITZBURG 3201
7)	Type of applicat	tion: RENEWAL AND NORMAL TRANSFER	8)	Operating Licence Number: LGKZN0403002621
9)	Vehicle Type: M		10)	1 X 14 (SEATED) + 0 (STANDING)
11)	Region: UMGUN	IGUNDLOVU		
	1 22069J238QHB00049432 - IMBALI UNIT BB TO SLATTER STREET PMB FROM TAXI RANK AT UNIT BB ALONG N1 ROAD, INTO N10 ROAD, INTO WILLOWFONTEIN ROAD, INTO FJ SITHOLE ROAD, LEFT INTO SUTHERLAND ROAD, RIGHT INTO EDENDALE ROAD, RIGHT INTO LONGMARKET STREET, (JABU NDLOVU STREET), LEFT INTO RETIEF STREET, LEFT INTO PIETERMARITZ STREET TO DESTINATION AT SLATTER STREET TAXI RANK PIETERMARITZBURG. RETURN. FROM SLATTER STREET TAXI RANK INTO PIETERMARITZ STREET TO WEST STREET TAXI RANK, RIGHT INTO LOOP STREET, INTO EDENDALE ROAD, LEFT INTO SUTHERLAND, RIGHT INTO SUTHERLAND, RIGHT INTO FJ SITHOLE INTO WILLOWFONTEIN ROAD TO N10 INTO TAXI RANK AT UNIT BB. RESTRICTION NO PICKING UP AND DROPPING OFF ON ROUTE BETWEEN UNIT BB AND RANK IN PIETERMARITZBURG CENTRAL.			
12.2	 22069J238QHB00049433 - IMBALI UNIT 18 TO SLATTER STREET PMB FROM RANK AT IMBALI UNIT 18 ALONG ROAD T3 INTO WILLOWFONTEIN ROAD FROM HERE SAME ROUTE AS ROUTE 1: FROM TAXI RANK AT UNIT BB ALONG N1 ROAD, INTO N10 ROAD, INTO WILLOWFONTEIN ROAD,INTO FJ SITHOLE ROAD, LEFT INTO SUTHERLAND ROAD, RIGHT INTO EDENDALE ROAD, RIGHT INTO LONGMARKET STREET, (JABU NDLOVU STREET), LEFT INTO RETIEF STREET, LEFT INTO PIETERMARITZ STREET TO SLATTER STREET RANK PIETERMARITZBURG. RETURN FROM SLATTER STREET RANK INTO PIETERMARITZ STREET TO WEST STREET RANK, INTO WEST STREET, RIGHT INTO LOOP STREET, INTO EDENDALE ROAD LEFT INTO SUTHERLAND , RIGHT INTO FJ SITHOLE INTO WILLOWFONTEIN ROAD INTO T3 TO RANK IN UNIT 18 RESTRICTION SAME RESTRICTION AS IN ROUTE 1. 			

		transport		GAZETTE
3		Department:		LGKZNG34-2023-NOV
4		Transport Province of KwaZulu-Natal		REGION: ALL
1)	Application Nur	nber: APP0165709	2)	Gazette Number: LGKZNG34-2023-NOV
3)	Applicant: CT M ID NO. 64020906 Association: BU		4)	Applicant Address: P O BOX 33 CATO RIDGE
5)	Existing Licence ID NO. 64050653	e Holder: MBONISENI NICHOLAS MVELASE 348083	6)	3680 Existing Licence Holder Address: PO BOX 2681 CATO RIDGE 3680
7)	Type of applicat	tion: RENEWAL AND NORMAL TRANSFER	8)	Operating Licence Number: LGKZN0403002612
9)	Vehicle Type: M		10)	1 X 14 (SEATED) + 0 (STANDING)
11) 12.1	Region: UMGUN	0053126 - NTUKUSWENI TO CATO RIDGE		
12.1	210 P2100H32100H32100H300053128 - MT0K05WENT TO CATO RIDGE FROM NTUKUSWENI RANK (KWANYONI) TO SIHONQANE DIVE PASS ST JULIUS SCHOOL, TURN LEFT MASHAYIBOBU ROAD TO KWAJABULA LION PAR ROAD RETURN TO SIHONQANE DRIVE, TURN RIGHT TO MAKHANDA ROAD, TURN RIGHT TO MAQATHA ROAD(SIWENI) AND RETURN LEFT TO MZOMUNYE ROAD, TURN LEFT TO SIHONQANE DRIVE, TURN LEFT TO MAKATI ROAD NCONCOSI PICK UP AND DROP, TURN LEFT TO SIHONQANE DRIVE, TURN LEFT INTO VONONO ROAD, TUEN RIGHT INTO SIHONQANE ROAD, TURN RIGHT INTO MANQINI ROAD, TURN RIGHT TO M52, TURN RIGH PICK UP AND DROP R103, TURN RIGHT INTO CATO RIDGE TAXI DIRECT AND RETURN.			GHT TO MAQATHA ROAD(SIWENI) AND RETURN LEFT TO O NCONCOSI PICK UP AND DROP, TURN LEFT TO SIHONQANE RN RIGHT INTO MANQINI ROAD, TURN RIGHT TO M52, TURN RIGHT
12.2	22068T22068T00	0057758 - UMSUNDUZI TO CAMPERDOWN		
	FROM UMSUNDUZI (KWAXIMBA) TAXI RANK RIGHT INTO M54 PASS EMKHAMBATHINI PRIMARY SHOOL, TURN LEFT TO MUTHI ROAD (MVWENI) RETURN TO M54 PICK AND DROP, TURN LEFT CROSS THE BRIDGE (UMNGENI) UNTIL ETHEKU STORE, TURN BACK TO D1004, TURN RIGHT INTO M54 UNTIL KWAXIMBA TAXI RANK. FROM KWAXIMBA TAXI RANK JOIN M52 (MAGAYISA ROAD) PICK AND DROP, TURN RIGHT TO EDDIE HAGAN DRIVE, TURN RIGHT R103, TURN RIGHT INTO N3 TURN LEFT INTO R603, TURN RIGHT INTO R603 NTO CAMPERDOWN TAXI RANK DIRECT AND RETURN.			
12.3	22065Q22068T1	0057749 - UMSUNDUZI TO CATO RIDGE		
	FROM UMSUNDUZI (KWAXIMBA) TAXI RANK RIGHT INTO M54 PASS EMKHAMBATHINI PRIMARY SCHOOL, TURN LEFT TO MUTHI ROAD (MVWENI) RETURN TO M54 PICK AND DROP, TURN LEFT CROSS THE BRIDGE (UMNGENI) UNTIL ETHEKU STORE, TURN BACK TO D1004, TURN RIGHT INTO M54 UNTIL KWAXIMBA TAXI RANK.			II PRIMARY SCHOOL, TURN LEFT TO MUTHI ROAD (MVWENI) IL ETHEKU STORE, TURN BACK TO D1004, TURN RIGHT INTO M54
		3A TAXI RANK JOIN M52 (MAGAYISA ROAD) PICK AND DROF GE TAXI RANK DIRECT AND RETURN.	P, TURN F	RIGHT TO EDDIE HAGAN DRIVE, TURN RIGHT R103, TURN RIGHT
12.4	2100H32100H30	0053125 - CATO RIDGE TO PIETERMARITZBURG		
	TO ALEN PATON	N AVENUE DROP OFF ONLY ENTER CHIEF ALBERT LUTHUL PIETERMARITZ, TURN RIGHT TO BOSHOFF STREET, TURN	I TURN R	P AND DROP TURN RIGHT TO UMLAAS ROAD INTO N3 TURN LEFT IGHT INTO LANGA LIBALELE STREET, TURN LEFT RETIEF STREET, DSEEN HAFFEJJEE STREET TURN LEFT HOOSEN HAFFEJEE
	OUTBOUND			
		IK INTO HAFFWJEE STREET, TURN RIGHT MASUKWANA RC N LEFT TO CATO RIDGE TAXI RANK.	AD, TUR	N LEFT TO OLD MAIN ROAD, TURN RIGHT INTO N3, TURN LEFT
12.5	2100H321002M1	0053127 - NTUKUSWENI TO PIETERMARITZBURG		
	FROM NTUKUKUSWENI RANK (KWANYONI) TO SIHONQANE DRIVE PASS AT JULIUS SCHOOL, TURN LEFT MASHAYIBOMVU ROAD TO KWAJABULA LION PARK ROAD RETURN TO SIHONQANE DRIVE, TURN RIGHT TO MAKHANDA ROAD, TURN RIGHT TO MANOATHA ROAD (SIWENI) AND RETURN LEFT TO MZOMUNYE ROAD, TURN LEFT TO SIHONQANE DRIVE, TURN LEFT INTO MAKATI ROAD NCONCOSI PICK UP AND DROP, TURN LEFT TO SIHONQANE DRIVE, TURN LEFT INTO VONON ROAD, TURN RIGHT TO M52, TURN RIGHT PICK UP AND DROP TURN RIGHT INTO N3 TURN LEFT INTO R603 PICK UP AND DROP TURN RIGHT TO UMLAAS ROAD INTO N3 TURN LEFT TO ALAN PATON AVENUE DROP OFF ONLY ENTER CHIEF ALBERT LUTHULI TURN RIGHT INTO LANGALIBALELE STREET, TURN LEFT RETIEF STREET, TURN RIGHT TO PIETERMARITZ, TURN RIGHT TO BOSHOFF STREET, TURN RIGHT HOSEEN HAFFEJEE STREET, TURN LEFT HOOSEN HAFFEJJEE TERMINAL NO.1 TAXI RANK DIRECT AND RETURN.			
12.6		0053128 - UMSUNDUZI TO PIETERMARITZBURG		
	FROM UMSUNDUZI (KWAXIMBA) TAXI RANK RIGHT INTO M54 PASS EMKHATHINI PRIMARY SCHOOL, TURN LEFT TO MUTHI ROAD (MVWENI) RETURN TO M54 PICK AND DROP, TURN LEFT CROSS THE BRIDGE (UMNGENI) ETHEKU STORE, TURN BACK TO D1004, TURN RIGHT INTO M54 UNTIL KWAXIMBA TAXI RANK. FROM KWAXIMBA TAXI RANK JOIN M52 (MAGAYISA ROAD) PICK AND DROP, TURN RIGHT TO EDDIE HAGAN DRIVE, TURN RIGHT RIO3, TURN RIGHT INTO N3 TURN LEFT INTO R603 PICK UP AND DROP TURN RIGHT TO UMLAAD ROAD INTO N3 TURN LEFT ALEN PATON AVENUE DROP OFF ONLY ENTER CHIEF ALBERT LUTHULI TURN RIGHT INTO LANGA LIBALELE STREET, TURN LEFT RETIEF STREET, TURN LEFT TO PIETERMARITZ, TURN RIGHT TO BOSHOFF STREET, TURN RIGHT HOSEEN HAFFEJEE TERMINAL NO.1 TAXI RANK DIRECT AND RETURN.			
	(II) FROM UMSUNDUZI (KWAXIMBA) TAXI RANK, TURN RIGHT TO M52 ENTER THE PICK POINT NO.3 (KWAMDLULI), TURN LEFT NAGLE DAM ROAD (M52) PASS NO.8, NO.7, NO.6, NO.5, NO.4, NO.3, NO.2, NO.1 PICK UP AND DROP, TURNRIGHT TO MBAVA & NAGLE DAM PICK UP DROP AND TURN BACK INTO M52 TO ENTER THE PICK POINT NO.3 (KWAMDLULI), TURN RIGHT CROSS THE BRIDGE STRICTLY NO PICK UP UNTIL R103 PICK UP AND DROP, TURN RIGHT INTO N3 TURN LEFT TO ALEN PATON AVENUE DROP OFF ONLY ENTER CHIEF ALBERT LUTHULI TURN RIGHT INTO LANGA LIBALELEL STREET, TURN LEFT RETIEF STREET, TURN LEFT TO PIETERMARITZ, TURN RIGHT TO BOSHOFF STREET, TURN RIHGT HOSEEN HAFFEJEE STREET, TURN LEFT HOOSEN HAFFEJEE TERMINAL NO.1 TAXI RANK DIRECT AND RETURN.			
	INTONGELA SCI TURN LEFT INTO CHIEF ALBERT I	O R603 PICK UP AND DROP TURN RIGHT TO UMLAAS ROAD LUTHULI TURN RIGHT INTO LANGA LIBALELE STREET, TUR	ok up, en Into N3 N left f	JMBA PICK POINT NO.1 PASS ISITHUMBA TOUISM, PASS ITER RADHOR, R103 PICK UP AND DROP TURN RIGHT INTO N3 ITURN LEFT TO ALEN PATON AVENUE DROP OFF ONLY ENTER IETIEF STREET, TURN LEFT TO PIETERMARITZ, TURN RIGHT TO EN HAFFEJEE TERMINAL NO.1 TAXI RANK DIRECT AND RETURN.

		transport		GAZETTE
2		Department:		
		Transport		
	Salar Salar	Province of KwaZulu-Natal		REGION: ALL
1)	Application Nun	nber: APP0165882	2)	Gazette Number: LGKZNG34-2023-NOV
3)	Applicant: SB M ID NO. 81092456		4)	Applicant Address: Q 600 UMLAZI T/SHIP
		VAMNYANDU TAXI OWNERS ASSOCIATION		UMLAZI I/SHIP 4066
5)	Existing Licence ID NO. 68020603	e Holder: GM SHOZI 325084	6)	Existing Licence Holder Address: 1658 KINGDOM ROAD NEWLANDS WEST DURBAN 4001
7)	Type of applicat	tion: NORMAL TRANSFER	8)	Operating Licence Number: LGKZN1203001878
9)	Vehicle Type: M		10)	1 X 9 (SEATED) + 0 (STANDING)
11)	Region: NINGIZ			
12.1	2206QB21004R0	0049767 - UMLAZI SECTION Z TO DURBAN METRO		
	FROM Z RANK JOIN ROAD 2403 TO PHASE 4.5.6.7.8, LEFT INTO ROAD 2456 INTO ROAD 2474 AND RETURN ALONG ROAD 2456, RIGHT INTO ROAD 2403, RIGHT INTO 107159, RIGHT INTO SOUTH SPINAL ROAD, TURN INTO (MR60), UMBUMBULU ROAD TO Y SECTION PHILANI AREA AND RETURN, TURN LEFT INTO MR60, RIGHT INTO ROAD 2103 U SECTION, TURN LEFT INTO ROAD 2108, RIGHT INTO MAYIBUYE DRIVE, TURN LEFT INTO GUM TREE CRESCENT, JOIN MAYIBUYE DRIVE AND PROCEED AS PER ROUTE 5.			
12.2	2206QB21004R0	0049768 - UMLAZI SECTION Z TO DURBAN METRO		
	FROM Z RANK JOIN MKHIWANE STREET, LEFT INTO MAYIBUYE DRIVE, TURN RIGHT INTO ROAD 1603, TURN RIGHT INTO UMDLEBE ROAD, RIGHT INTO BANANA ROAD, LEFT JOIN UMDLEBE ROAD, RIGHT INTO ROAD 1603 INTO ROAD 1703, 1702, UNIT 17, TURN RIGHT, JOIN MANGOSUTHU HIGHWAY AND PROCEED AS PER ROUTE 5.			
12.3	FROM Z RANK, J	TO NGWENYA GROVE, TURN RIGHT INTO BOYI SIMELANE A	TURN RIG AVENUE,	HT INTO DINIZULU GROVE, TURN RIGHT INTO BHUBESI PLACE AA, LEFT INTO MUGABE ROAD, LEFT INTO SOUTH SPINAL ROAD AND
12.4	2206QB21004R0	0049766 - UMLAZI SECTION Z TO DURBAN METRO		
	SECTION, SOUT	H SPINAL ROAD, TURN INTO BHAMBATHA STREET, TURN E LN, TURN RIGHT INTO MAFUKUZELA STREET, TURN LEFT	INTO SHA F INTO MS	AA AND RETURN RIGHT INTO SOUTH SPINAL ROAD TO CC KA CIRCLE (BB). TURN RIGHT INTO BHAMBATHA STREET, TURN QHOBOZA CRESCENT, TURN LEFT INTO MNYANDU ROAD, TURN LEFT INTO SOUTH SPINAL ROAD AND PROCEED AND PROCEED AS
12.5	2206QB21004R0	0049769 - UMLAZI SECTION Z TO DURBAN METRO		
	ROAD, TURN RIC TURN LEFT INTO JOIN M4 FREEW	GHT INTO ROAD 2403, INTO MAYIBUYE STREET, TURN LEF D ROAD 421 AND JOIN MANGOSUTHU HIGHWAY, V ROBOT	T INTO PH , PASS EZ RN LEFT I	ENZANGAKHONA CLOSE AND RETURN RIGHT INTO SOUTH SPINAL HAMBILI ROAD, P SECTION, TURN RIGHT INTO MAYIBUYE DRIVE, IMBUZINI, PASS MSHIYENI HOSPITAL, PASS REUNION, JOIN M30, NTO FIELD STREET, TURN LEFT INTO PINE STREET, ALONG N REVERSE.
	ROAD, RIGHT IN INTO SARNIA RO	TOMANGOSUTHU HIGHWAY TO SOUTH COAST ROAD PAS	S WEMA,	GHT INTO ROAD 1603, INTOEPHRAIM MDALA INTO MAPHUMULO MOBENI, CLAIRWOOD, LEFT INTO EDWIN SWALES VCDRIVE RIGHT WICK AVENUE, RIGHT INTO ALICE STREET, RIGHT INTO MARKET
				IING LEFT INTO EZIMBUZINI TAXI RANK OR PROCEED JOINING OLD OSI ALBERTLUTHULI FREEWAY AND PROCEED TO RANK 101/50.
	HIGHWAY INTO		ALBERT L	SPITAL AND TURNING LEFT INTO AN ONRAMP TO MANGOSUTHU JTHULI FREEWAY). LEFT INTO MOORE ROAD OFF RAMP INTO ROCEED TO RANK 101/50 ON MARKET ROAD.
	ALTERNATIVE			
	ROAD, INTO LEC		CE STREE	RACE, RIGHT INTO STANGER STREET, LEFT INTO ORDNANCE T, RIGHT INTO MARKET ROAD AND PROCEED TO RANK 101/50 ON SE.
				TINTO ALICE STREET, RIGHT INTO GREYSTREET, RIGHT INTO ANK 101 AND RETURN SUBSTANTIALLY ALONG THE SAME ROUTE

		transport Department:		GAZETTE LGKZNG34-2023-NOV
4		Transport Province of KwaZulu-Natal		REGION: ALL
1)	Application Num	iber: APP0165707	2)	Gazette Number: LGKZNG34-2023-NOV
3)	Applicant: ND Zo ID NO. 62090504 Association: PA		4)	Applicant Address: PO BOX 8554 CUMBERWOOD PIETERMARITZBURG
5)	Existing Licence ID NO. NOT APP	Holder: NOT APPLICABLE LICABLE	6)	3235 Existing Licence Holder Address: NOT APPLICABLE
7)	Type of applicat	ion: NEW OPERATING LICENCE	8)	Operating Licence Number: LGKZN0403001010
9)	Vehicle Type: M	INIBUS TAXI	10)	1 X 9-16 (SEATED) + 0 (STANDING)
11)	Region: UMGUN	GUNDLOVU		
12.1	 22068T22068T200652500 - MALUKAZI. INBOUND: FROM PATA TAXI TERMINAL/S1 (KPE0153) TO PIETERMARITZ:BOURKE-SLATTER (KPC0018) ROUTE: POLITIQUE, V680, V686, RETURN V686, V680 (TO BRIDGE), RETURN V680, POLITIQUE, H1, RETURN H1, POLITIQUE, MOUNTPATRIDGE, ROUT 13, MR7,MOSES MABHIDA (EDENDALE), LANGALIBALELE(LONGMARKET), RETIEF, PIETERMARITZ;SLATTER STREET. OUTBOUND: FROM PIETERMARITZ:BOURKE-SLATTER (KPC0018) TO PATATAXITERMINAL/S1 (KPE0153) ROUTE: PIETERMARITZ, PINE,MOSES MABHIDA(EDENDALE), MR7, ROUTE13, MOUNT PATRIDGE, POLITIQUE, V680 (TO BRIDGE)RETURN V680, V680, RETURN V680, V680, POLITIQUE, H1, POLITIQUE. ALTERNATIVE ROUTINGS OUTBOUND A.PIETERMARITZ,WEST STREET BUS/TAXI STATION,WEST,LOOP,MOSES MABHIDA(EDENDALE), MR7, ROUTE 13, MOUNT PATRIDGE, POLITIQUE, V6 TO BRIDGE)RETURN V680, V686, RETURN V686, V680, POLITIQUE, H1, RETURN H1, POLITIQUE B.PIETERMARITZ,WEST STREET BUS/TAXI STATION,WEST,LOOP,MOSES MABHIDA(EDENDALE), MR7, ROUTE 13, MOUNT PATRIDGE, POLITIQUE, V6 (TO BRIDGE)RETURN V680, V686, RETURN V686, V680, POLITIQUE, H1, RETURN H1, POLITIQUE B.PIETERMARITZ,WEST STREET BUS/TAXI STATION, WEST,BURGER,MOSES MABHIDA(EDENDALE), MR7, ROUTE13, MOUNT PATRIDGE, POLITIQUE, V680 (TO BRIDGE)RETURN V686, V680, POLITIQUE, H1, RETURN H1, POLITIQUE B.PIETERMARITZ, WEST STREET FURN V686, V680, POLITIQUE, H1, RETURN H1, POLITIQUE C.PIETERMARITZ, WEST STREETTAXISTATION, WEST,BURGER,MOSES MABHIDA(EDENDALE), MR7, ROUTE13, MOUNT PATRIDGE, POLITIQUE, V680 (TO BRIDGE), RETURN V686, V680, POLITIQUE, H1, RETURN H1, POLITIQUE C.PIETERMARITZ, WEST STREETTAXISTATION, WEST,BURGER, MOSES MABHIDA(EDENDALE), MR7, ROUTE 13, MOUNT PATRIDGE, POLITIQUE, C.PIETERMARITZ, WESTSTREETTAXISTATION, WEST,BURGER, MOSES MABHIDA(EDENDALE), MR7, ROUTE 13, MOUNT PATRIDGE, POLITIQUE, H1, RETURN H1, POLITIQUE C.PIETERMARITZ, WESTSTREETTAXISTATION, WEST, PURGER, ALCAMPSOBRIET,MOSES MABHIDA(EDENDALE), MR7, ROUTE 13, MOUNT PARTRIDGE,POLITIQU			DLITIQUÈ, H1, RETURN H1, POLITIQUE, MOUNTPATRIDGE, ROUTE TERMARITZ,SLATTER STREET. INAL/S1 (KPE0153) PATRIDGE, POLITIQUE, V680 (TO BRIDGE)RETURN V680, V686, EDENDALE), MR7, ROUTE 13, MOUNT PATRIDGE, POLITIQUE, V680 POLITIQUE PA(EDENDALE), MR7, ROUTE 13, MOUNT PATRIDGE, POLITIQUE, N H1, POLITIQUE , NOSES MABHIDA(EDENDALE), MR7, ROUTE 13, MOUNT , POLITIQUE, H1 RETURN H1, POLITIQUE.
12.2	 22068T22068T00052496 - FLATS . INBOUND: FROM PATA TAXI TERMINAL/S1 (KPE0153) TO PIETERMARTZ: BOURKE-SLATTER (KPC0018) ROUTE: POLITIQUE, S1, S18, S108, RETURN S18, S1, POLITIQUE, MOUNT PATRIDGE, ROUTE 13, MR7, MOSES MABHIDA (EDENDALE), LANGALIBALEL (LONGMARKET), RETIEF, PIETERMARITZ, SLATTER STREET. OUTBOUND: FROM PIETERMARITZ, BOURKE-SLATTER (KPC0018) TO PATA TAXI TERMINAL/S (KPE0153) ROUTE: PIETERMARITZ, PINE, MOSES MABHIDA (EDENDALE) MR7, ROUTE 13, MOUNT PARTRIDGE, POLITIQUE. ALTERNATIVE ROUTING OUTBOUND A: PIETERMARITZ, WEST STREET BUS/TAXISTATION, WEST, LOOP. MOSES MABHIDA (EDENDALE), MR7, ROUTE13, MOUNT PARTRIDGE, POLITIQUE B:PIETERMARITZ, WEST STREET BUS/TAXISTATION, WEST, BURGER, MOSES MABHIDA (EDENDALE), MR7, ROUTE 13, MOUNT PARTRIDGE, POLITIQUE C:PIETERMARITZ, WEST STREET BUS/TAXISTATION, WEST, BURGER, MOSES MABHIDA (EDENDALE), MR7, ROUTE 13, MOUNT PARTRIDGE, POLITIQUE C:PIETERMARITZ, WEST STREET BUS/TAXISTATION, WEST, PRINCE ALFRED, CAMPSDRIFT, MOSES MABHIDA (EDENDALE), MR7, ROUTE 13, MOUNT PARTRIDGE, POLITIQUE RESTRICTION: ALONG ROUTE 13, ONLY OFF-LOADING OF PASSENGERS IS PERMITTED. THE LOADING OF PASSENGERS ALONG THIS SECTION OF THE ROUTE IS NOT PERMITTED. SPECIAL CONDITIONS NONE DISPUTES AGAINST PATA TAXI ASSOCIATION BY AZALEA TAXI ASSOCIATION. 			

		transport		GAZETTE
2000		Department:		
		Transport		LGKZNG34-2023-NOV
	AND AND AND	Province of KwaZulu-Natal		REGION: ALL
12.3	22068T22068T00	132132 - WATERCAN.		
		/I PATA TAXI TERMINAUS/S1 (KPE0153) QUE TO AZALEA UNIT S (WATERCAN) –F	TO PITERMARITZ:BOURKE-SLATTER (KPC0018) OLITIQUE ROAD (KPE0162).	
	RETURN. POLITIQUE, MC STREET.	UNT PATRIDGE, ROUTE 13, MR7, MOSE	S MABHIDA (EDENDALE),LANGALIBALELE(LONG	GMARKET),RETIEF, PIETERMARITZ, SLATTER
			KPC0018) TO PATA TAXI TERMINAL/S1 (KPE015 DALE),MR7, ROUTE 13, MOUNT PATRIDGE,POLI	
	ALTERNATIVE F	OUTING:		
	A:POLITIQUE, S POLITIQUE ROA ROUTE 13, MR7	1, Y957, POLITIQUE TO AZALEA UNIT S (D (KPE 0162), RETURN POLITIQUE,MOU MOSES MABHIDA(EDENDALE),LANGAL RETIEF,PIETERMARITZ,SLATTER	NT PATRIDGE,	
		Z,WEST STREET BUS/TAXI STATION,WE		
	B:PIETERMARIT	IDALE)MR7 ROUTE 13,MOUNT PATRIDG Z,WEST STREET BUS/ TAXI STATION, W	ÉST,BURGER,MOSES	
	C:PIETERMARIT	DALE) ROUTE13,MOUNT PARTRIDGE,P0 Z,WEST STREET BUS/TAXI STATION,WE OSES MABHIDA (EDENDALE),MR7,ROU	ST,PRINCE ALFRED,	
	PATRIDGE,POLI	TIQUE		
		13, ONLY OFF-LOADING OF PASSENGEI D.	RS IS PERMITTED. THE LOADING OF PASSENGE	ERS ALONG THIS SECTION OF THE ROUTE IS
	NONE DISPUTES AGAI NONE.	NST PATA TAXI ASSOCIATION		
12.4	22068T22068T00	132134 - VUBAMASI.		
	INBOUND: FROM	I PATA TAXI TERMINUS/S1 (KPE0153) T	DBOURKE-SLATTER (KPC0018).	
		QUE, S1, Y911, Y912, Y910, Y906, S1, POI RETIEF,PIETERMARIZ,SLATTER STREE	ITIQUE, MOUNT PATRIDGE, ROUTE 13, MR7, M	OSES MABHIDA (EDENDALE) ANGALIBALELE
	OUTBOUND: FR	OM PIETERMARITZ: BOURKE-SLATTER	KPC0018) TO PATA TAXI TERMINUS/S1 (KPE01	53).
	ROUTE: PIETER	MARITZ, PINE, MOSES MABHIDA (EDEND	ALE),MR7 ROUTE 13,MOUNT PATRIDGE,POLITIC	QUE.
	ALTERNATIVE F	OUTING:		
	A:POLITIQUE,S1	,Y957,POLITIQUE,MOUNT PATRIDGE,RO RETIEF,PIETERMARITZ,SLATTER	UTE 13 MR7, MOSES MABHIDA (EDENDALE), LAN	IGALIBALELE
	MABHIDA(EDEN	Z,WEST STREET BUS/TAXI STATION,WE DALE),MR7ROUTE 13,MOUT PARTRIDGI Z,WEST STREET BUS/TAXI STATION,WE	E,POLITIQUE	
	C:PIETERMARIT	DALE),MR7,ROUTE 13,MOUNT PARTRID Z,WEST STREET BUS/TAXI STATION,WE RIDGE,POLITIQUE.		T,MOSES MMABHIDA (EDENDALE),MR7,ROUTE
12.5	22068T22068T00	132135 - BONGUDUNGA.		
	INBOUND: FROM	I PATA TAXI TERMINUS/S1 (KPE0153) T	PIETERMARITZ: BOURKE-SLATTER (KPC0018)	
	POLITIQUE, S1F	2 TO RESERVOIR, RETURN H2, POLITIC ,RETIEF,PIETERMARITZ,SLATTER STRE	UE, MOUNT PATRIDGE,ROUTE 13,MR7,MOSES ET.	MABHIDA (EDENDALE)LANGALIBALELE
	OUTBOUND: FR ROUTE.	OM PIETERMARITZ:BOURKE-SLATTER(I	PC0018) TO PATA TAXI TERMINUS/S (KPE0153))
		PINE,MOSES MABHIDA (EDENDALE),MR	7,ROUTE 13, MOUNT PATRIDGE,POLITIQUE	
	ALTERNATIVE F	OUTING:		
	B:PIETERMARIT C:PIETERMARIT			ROUTE13,MOUNT PARTRIDGE,POLITIQUE
	RESTRICTIONS			
	ALONG ROUTE NOT PERMITTE SPECIAL COND	D.	RS IS PERMITTED. THE LOADING OF PASSENGE	ERS ALONG THIS SECTION OF THE ROUTE IS
	NONE	NST PATA TAXI ASSOCIATION		
	NONE.			

		transport Department:		GAZETTE
1		Transport		LGKZNG34-2023-NOV
	States and States	Province of KwaZulu-Natal		REGION: ALL
1)	Application Nun	nber: APP0165994	2)	Gazette Number: LGKZNG34-2023-NOV
3)	Applicant: QL N ID NO. 62081706 Association: DA		4)	Applicant Address: SIZANANI STORE DALTON PO BOX 1 3236
5)	Existing Licence ID NO. 61041253	e Holder: EK NGUBANE 305080	6)	Existing Licence Holder Address: FAYE LOCATION P O BOX 834 DALTON KWA-ZULU NATAL 3250
7)	Type of applicat LICENCE	tion: DECEASED TRANSFER AND NEW OPERATING	8)	Operating Licence Number: LGKZN0403002398
9)	Vehicle Type: M	INIBUS TAXI	10)	1 X 9-16 (SEATED) + 0 (STANDING)
11)	Region: UMGUN	IGUNDLOVU		
12.1	22068T2100H300	0049467 - NEW HANOVER TO PIETERMARITZBURG		
		/I NEW HANOVER RANK - MR6 (KPX0050) VIA MR6, GREYTOV ITAL CENTRE CAR PARK (KPC0083).	VN, CHU	RCH, OLD MARKET, TO LONGMARKET STREET RANK NO. 4
		DM: LONGMARKET STREET RANK NO.4 ADJACENT CAPITAL R6 TO (DESTINATION): NEW HANOVER RANK MR6 (KPX0050)		E CAR PARK (KPC0083) VIA: LONGMARKET, EAST, CHURCH,
12.2	2100H32202C710	0049468 - NEW HANOVER TO GREYTOWN		
		/I NEW HANOVER RANK MR6 (KPX0060) VIA MR6 TO GREYTC OM GREYTOWN VIA MR6 TO NEW HANOVER RANK- MR6 (KF		
12.3	2100H32100H300	0049469 - NEW HANOVER TO DALTON		
		/I NEW HANOVER RANK- MR6 (KPX0050) VIA MR6, P156 TO D OM DALTON RANK NO.1 (KPX0050) VIA: P156, MR6 TO NEW H		
12.4	238O0Y2100H30	0049462 - DALTON TO PIETERMARITZBURG		
	INBOUND FROM: DALTON – RANK NO.1 (KPX0051) VIA P503, P36, MR52, P424, MR6, GREYTOWN, CHURCH, OLD MARKET TO LONGMARKET - ADJACENT CAPITAL CENTRE CAR PARK RANK NO.4, (KPC0083). OUTBOUND: FROM LONGMARKET STREET - ADJACENT CAPITAL CENTRE CAR PARK NO.4 (KPC0083), VIA LONGMARKET, EAST, CHURCH, GREYTOWN, MR6, P424, MR25, P36, P503 TO DALTON RANK NO.4 (KPX0051).			
12.5	2100H321004R10	0049465 - DALTON TO TONGAAT		
		/I DALTON RANK NO.1 (KPX0051) VIA P581, P156, MR25 (P2-2 OM TONGAAT VIA (P2-2), MR25, P181 TO DALTON RANK NO.		
12.6	2100H32100H300	0049470 - NJENGABANTU TO DALTON		
		/ NJENGABANTU VIA P278, P158, P156 TO DALTON RANK NC OM DALTON RANK NO.1 (KPX0051) VIA P156, P158, P278 TO		

		transport Department: Transport Province of KwaZulu-Natal		GAZETTE LGKZNG34-2023-NOV REGION: ALL
1)	Application Nun	nber: APP0165690	2)	Gazette Number: LGKZNG34-2023-NOV
3)	Applicant: DJ HI ID NO. 63010103 Association: BE		4)	Applicant Address: P. O BOX 479 BERGVILLE 3350
5)	Existing Licence ID NO. NOT APF	e Holder: NOT APPLICABLE LICABLE	6)	Existing Licence Holder Address: NOT APPLICABLE
7)	Type of applicat	ion: NEW OPERATING LICENCE	8)	Operating Licence Number: LGKZN0303000635
9)	Vehicle Type: M	INIBUS	10)	1 X 15 (SEATED) + 0 (STANDING)
11)	Region: UTHUK	ELA		
12.1		047620 - SANDLWANA - BERGVILLE ANA TAXI RANK, STRAIGHT WITH P1359, RETURN O	ON THE SAME ROU	ITE
12.2	FROM BERGVILI KINGSWAY, AND TO UNDERSON) TURN RIGHT TO P340. TURN RIGHT TO R74, TURN	N RIGHT TO N5, TU EPPE STREET,RIG	RAT STREET, TURN RIGHT TO TATHAM ROAD, TURN TO JRN LEFT N3, STRAIGHT JOIN M2, LEFT TO HORROW ROAD, LEFT HT INTO RISSIK STREET, TURN RIGHT TO DEVILLIERS STREET, TO THE SAME ROUTE.

	transport Department: Transport Province of KwaZulu-Natal		GAZETTE LGKZNG34-2023-NOV REGION: ALL
1)	Application Number: APP0165687	2)	Gazette Number: LGKZNG34-2023-NOV
3)	Applicant: NGCOBO MM ID NO. 6903105653082 Association: IMBALI 18,BB,& 14 TAXI ASSOCIATION	4)	Applicant Address: SHOP NO 5 FRASER LANE PIETERMARITZBURG 3201
5)	Existing Licence Holder: NOT APPLICABLE ID NO. NOT APPLICABLE	6)	Existing Licence Holder Address: NOT APPLICABLE
7)	Type of application: NEW OPERATING LICENCE	8)	Operating Licence Number: LGKZN0403000669
9)	Vehicle Type: MINIBUS TAXI	10)	1 X 9-16 (SEATED) + 0 (STANDING)
11)	Region: UMGUNGUNDLOVU		
	12.1 22069J238QHB00049432 - IMBALI UNIT BB TO SLATTER STREET PMB FROM TAXI RANK AT UNIT BB ALONG N1 ROAD, INTO N10 ROAD, INTO WILLOWFONTEIN ROAD, INTO FJ SITHOLE ROAD, LEFT INTO SUTHERLAND ROAD, RIGHT INTO EDENDALE ROAD, RIGHT INTO LONGMARKET STREET, (JABU NDLOVU STREET), LEFT INTO RETIEF STREET, LEFT INTO PIETERMARITZ STREET TO DESTINATION AT SLATTER STREET TAXI RANK PIETERMARITZBURG. RETURN. FROM SLATTER STREET TAXI RANK INTO PIETERMARITZ STREET TO WEST STREET TAXI RANK, RIGHT INTO LOOP STREET, INTO EDENDALE ROAD, LEFT INTO SUTHERLAND, RIGHT INTO FJ SITHOLE INTO WILLOWFONTEIN ROAD TO N10 INTO TAXI RANK AT UNIT BB. RESTRICTION NO PICKING UP AND DROPPING OFF ON ROUTE BETWEEN UNIT BB AND RANK IN PIETERMARITZBURG CENTRAL.		
12.2	FROM RANK AT IMBALI UNIT 18 ALONG ROAD T3 INTO WILLOWFONTEIN ROAD FROM HERE SAME ROUTE AS ROUTE 1: FROM TAXI RANK AT UNIT BE ALONG N1 ROAD, INTO N10 ROAD, INTO WILLOWFONTEIN ROAD,INTO FJ SITHOLE ROAD, LEFT INTO SUTHERLAND ROAD, RIGHT INTO EDENDALE ROAD, RIGHT INTO LONGMARKET STREET, (JABU NDLOVU STREET), LEFT INTO RETIEF STREET, LEFT INTO PIETERMARITZ STREET TO SLATTER STREET RANK PIETERMARITZBURG. RETURN FROM SLATTER STREET RANK INTO PIETERMARITZ STREET TO WEST STREET RANK, INTO WEST STREET, RIGHT INTO LOOP STREET, INTO EDENDALE ROAD LEFT INTO SUTHERLAND, RIGHT INTO FJ SITHOLE INTO WILLOWFONTEIN ROAD INTO T3 TO RANK IN UNIT 18 RESTRICTION SAME RESTRICTION AS IN ROUTE 1.		

		transport Department: Transport Province of KwaZulu-Natal		GAZETTE LGKZNG34-2023-NOV REGION: ALL
1)	Application Nur	nber: APP0166002	2)	Gazette Number: LGKZNG34-2023-NOV
3)	Applicant: GM M ID NO. 55030556 Association: MA		4)	Applicant Address: P.O. BOX 4208 SUNDUMBILI
5)	Existing Licence ID NO. NOT APP	e Holder: NOT APPLICABLE PLICABLE	6)	4491 Existing Licence Holder Address: NOT APPLICABLE
7)	Type of applicat	tion: NEW OPERATING LICENCE	8)	Operating Licence Number: LGKZN0903000095
9)	Vehicle Type: M	IINIBUS	10)	1 X 15 (SEATED) + 0 (STANDING)
11)	Region: ILEMBE	E		
12.1	2206WA2206W9	00047517 - MANDINI TAXI RANK TO NONGOMA	6	
	FROM MANDINI TAXI RANK USE THE OUTWARDS ROUTES AS STATED IN ROUTE 2 ABOVE THEN ALONG R66 BECOMING KING DINIZULU HIGHWAY IN ULUNDI WHICH CHANGES BACK TO R66 AFTER PASSING ULUNDI, THEN IN NONGOMA STILL ALONG THE SAME ROUTE TURN LEFT INTO NONGOMA TAXI RANK. REVERSE ROUTE.			
				THE STARTING POINT USING THE SAME FORWARD ROUTE.
12.2		10047518 - MANDINI TO EMPANGENI		THE STARTING FOINT USING THE SAME FORWARD ROUTE.
	FROM MANDINI TAXI RANK EITHER DRIVE ALONG ROAD NO.P459 THEN JOIN ROAD NO.258 TOWARDS R102 NORTHWARDS OR DRIVE ALONG ROAD NO.P459 BECOMING WHITE STREET AT ISITHEBE AND PROCEED ALONG AS DETAILED ABOVE IN ROUTE 2 TOWARDS R102,AT EMPANGENI R102 BECOMES GRANTHAM HIGHWAY THEN TURN RIGHT TOWARDS FOURTH AVENUE CIRCLE THEN LEFT AND DRIVE ALONG TANNER ROAD THEN RIGHT INTO A DRIVE-WAY WHICH LEADS TO EMPANGENI TAXI RANK A AND FINALLY LEFT INTO A LONG DISTANCE TAXI RANK. REVERSE ROUTE. FROM EMPANGENI TAXI RANK JOIN TANNER ROAD THEN TURN LEFT AND DRIVE INTO FOURTH AVENUE CIRCLE AND PROCEED ALONG R102, USE THE SAME FORWARD ROUTE TO DRIVE BACK TO THE STARTING POINT.			
12.3	2206WA1205GJ1	10047523 - MANDINI TO STANGER		
	BLYTHEDALE BI	TAXI RANK MAKE USE OF OUTWARD ROUTES AS DETA EACH IN STANGER TURN RIGHT INTO LINK STREET AN USING THE SAME ROUTE		TE 1 ABOVE THEN AT AN INTERSECTION OF R102 AND IN JOINING BALCOMB STREET THEN LEFT INTO STANGER TAXI
12.4	2206WA2206LS10047529 - MANDINI TAXI RANK TO DURBAN TAXI RANK FROM MANDINI TAXI RANK PROCEED ALONG AN OUTWARD ROAD FROM THE RANK THEN TURN RIGHT INTO ROAD NO.P459, DRIVE ALONG THEN TURN LEFT INTO ROAD NO.258 THEN PROCEED ONTO AN ON RAMP TO R102, TURN LEFT SOUTHWARDS ALONG R102.AT STANGER TURN LEFT INTO BLYTHEDALE BEACH DRIVE ALONG R74 AND THEN JOIN INTO N2 FREEWAY. PROCEED ALONG N2 FREEWAY AND TURN LEFT AT UMHLANGA INTO M41 LEFT INTO M4, THEN PROCEED TOWARDS THE CITY CENTRE ALONG M4 AND TURN RIGHT INTO M17W ARGYLE ROAD THEN LEFT INTO R102 UMGENI ROAD. PROCEED ALONG AND TURN RIGHT INTO LEOPOLD STREET THEN LEFT MARKET ROAD AND THEN JOIN WILLIAMS ROAD. TURN RIGHT INTO SMITH STREET THEN RIGHT INTO WARWICK AVENUE. RIGHT INTO ALICE STREET AND THEN LEFT INTO ALBERT STREET AND PARK ON THE RIGHT INTO THE TEACHER'S CENTRE TAXI RANK.			
	ALTERNATIVE ROUTE FROM MANDINI TAXI RANK PROCEED AS STATED ABOVE IN ROUTE 1.ALONG ROAD NO.258 TURN RIGHT INTO N2 FREEWAY DRIVE ALONG AND AT E.B CLOETE JUNCTION TURN LEFT INTO N3 TOWARDS EAST THEN JOIN OLD DUTCH ROAD BECOMING ALICE STREET THEN RIGHT INTO MARKET ROAD PROCEED ALONG AND DROP OFF PASSENGERS AT BEREA STATION THEN PROCEED ALONG WILLIAMS ROAD AND TURN RIGHT INTO SMIT STREET AND PROCEED AS STATED ABOVE TO THE FINAL DESTINATION.			
	PROCEED STRA ROAD THEN PR	R'S CENTRE TAXI RANK EITHER RIGHT INTO UMGENI RO AIGHT INTO N3 FREEWAY AND DRIVE BACKWARDS USIN OCEED AS STATED IN THE FORWARD ROUTE ABOVE.	NG THE SAME	GHT INTO LEOPOLD STREET AND JOIN CANONGATE ROAD THEN E FORWARD ROUTE AS STATED ABOVE OR DRIVE ALONG UMGENI
12.5	FROM MANDINI	10047487 - MANDINI TAXI RANK TO MELMOTH TAXI RAN TAXI RANK USE THE OUTWARD ROUTES AS STATED IN RIGHT INTO VICTORIA STREET AND THEN TURN LEFT IN	I ROUTE 2 AE	BOVE THEN ALONG R66/ R34 MELMOTH BECOMING PIET RETIEF H TAXI RANK.
		H TAXI RANK TURN RIGHT INTO VICTORIA STREET AND D THE STARTING POINT USING THE SAME FORWARD R		PIET RETIEF STREET BECOMING R66 PROCEED ALONG
12.6	FROM MANDINI	ZULU HIGHWAY IN ULUNDI TURN RIGHT INTO PRINCESS		OVE THEN ALONG R66/ R34 BECOMING R66 WHICH CHANGES TREET THEN LEFT INTO ULUNDI TAXI RANK.
			EET THEN LE	FT INTO KING DINIZULU HIGHWAY BECOMING R66 THEN DRIVE

		transport Department: Transport Province of KwaZulu-Natal	GAZETTE LGKZNG34-2023-NOV REGION: ALL
12.7	2206WA22071T1	0047514 - MANDINI TO ESHOWE	
	ALSO CHANGES	TAXI RANK TURN LEFT INTO ROAD NO.P459 BECOMING WHITE STREET AT ISITI 5 INTO ROAD NO.P265, PROCEED ALONG AND TURN LEFT AND JOIN R102.TURN IG R66, TURN LEFT INTO ROAD NO.P323 BECOMING JOHN ROSS HIGHWAY THEI) AND INTO A ROAD WHICH LEADS TO ESHOWE TAXI RANK.	LEFT AND
		OUTE: TAXI RANK TURN RIGHT INTO ROAD NO.459 TURN LEFT INTO ROAD NO. 258 PRI TURN LEFT INTO R102 THEN DRIVE ALONG AS STATED ABOVE TO THE FINAL DI	
	AND PROCEED	/: IOAD NO 258 AND TURN LEFT INTO N2 FREE WAY THEN LEFT INTO R66 ESHOW! ALONG R66 THEN LEFT TURN INTO KANGELA ROAD AND LEFT TURN IN TO MAN VE AND LEFT INTO OSBORNE ROAD THEN RIGHT INTO A ROAD WHICH LEADS T	GOSUTHU
	BACKWARDS US	'E: TAXI RANK TURN LEFT INTO MAIN ROAD THEN RIGHT INTO JOHN ROSS HIGHW SING THE SAME FORWARD ROUTE OR FROM JOHN ROSS HIGHWAY PROCEED I BUTHELEZI DRIVE AND RIGHT INTO KANGELA ROAD THEN RIGHT INTO R66 AND	NTO OSBORNE ROAD, THEN RIGHT INTO
12.8	FROM MANDINI ALONG N2 FREE	00047516 - MANDINI TAXI RANK TO MTUBATUBA TAXI RANK TAXI RANK USE THE OUTWARD ROUTES MENTIONED IN ROUTE 2 ABOVE THEN E WAY. DRIVE ALONG N2 AND AFTER PASSING KWAMSANE TOWNSHIP TURN RI T INTO RIVERVIEW ROAD AND THEN RIGHT INTO INYATHI ROAD RIGHT AGAIN I HE TAXI RANK.	GHT INTO ROAD NO.P237/ R618 PROCEED ALONG
	RETURN ROUTE FROM MTUBATU THE SAME FOR	JBA TAXI RANK DRIVE ALONG INKOSI MTUBATUBA ROAD THE TURN LEFT INTO	INYATHI ROAD AND THEN DRIVE BACKWARDS USING
12.9	FROM MANDINI	0047527 - MANDINI TAXI RANK TO MKUZE TAXI RANK TAXI RANK MAKE USE OF OUTWARDS ROUTES AS DETAILED IN ROUTES 8 & 9 Å TE 14 ABOVE AND ARRIVE AT MKUZE TAXI RANK.	ABOVE, THEN ALONG R102 PROCEED ALONG AS

1		transport Department:		GAZETTE
1		Transport		LGKZNG34-2023-NOV
	Ministerie Auto	Province of KwaZulu-Natal		REGION: ALL
1)	Application Num	ber: APP0166012	2)	Gazette Number: LGKZNG34-2023-NOV
3)	Applicant: ST NT ID NO. 770624092 Association: KW		4)	Applicant Address: PO BOX 494 KWANGWANASE 3973
5)	Existing Licence ID NO. 480425029	Holder: TJ NTOMBELA 98081	6)	Existing Licence Holder Address: PO BOX 494 KWANGWANASE 3973
7)	Type of applicati	on: DECEASED TRANSFER AND NEW OPERATING	8)	Operating Licence Number: LGKZN0603000764
9)	Vehicle Type: MI	NIBUS	10)	1 X 15 (SEATED) + 0 (STANDING)
11)	Region: UMKHAN	NYAKUDE		
12.1	22079A2207XJ100	052192 - KWANGWANASE TO EMPANGENI		
	FROM KWANGWANASE WE TAKE R22/5 WEST ROAD, STRAIGHT TO EPHELINDABA CYCLE AND CONTINUE TO R522/5, PASS SKHEMELE AND CROSS PONGOLA RIVER, PASS MALWALWA BOOM GATE PASS BHAMBANANA AND TURN LEFT TO R522/1 TO JOZINI PASS NKOKONI, TURN LEFT TO N2 SOUTH, STRAIGHT N2, PASS MKUZE, PASS BABAYALAA HOTEL, PASS HLUHLUWE, PASS MTUBA, VIA MBONAMBI, PASS NSELENI STRAIGHT N2 Y- JUNCTION, TURN RIGHT TO R102, WE GO STRAIGHT TO THE SECOND ROBOT, TURN LEFT, TAKE RIGHT TO TANNER ROAD, TURN LEFT TO B-RANK AND RETURN TO SAME ROUTE.			
12.2	22079A22077Z10052193 - KWANGWANASE TO MKUZE			
	FROM KWANGWANASE TAXI RANK WE TAKE R22/5 WEST ROAD, STRAIGHT TO PHELINDABA CYCLE, TAKE R522/5 WEST, PASS SCABAZINI, PASS SKHEMELELE, PASS MAKWAKWA, PASS BHAMBANANA, TURN INTO R22/51 PASS JOZINI, NKONKONI, TURN LEFT INTO N2 SOUTH, DRIVE 12KM, TURN LEFT INTO MKUZE TAXI RANK AND RETURN ON THE SAME ROUTE.			
12.3	22079A22079A000	052194 - KWANGWANASE TO INGWAVUMA		
	SKHEMELELE PA	ANASE TAXI RANK WE TAKE R22/5 WEST ROAD, PASS PHEI SS MAKWAKWA, BHAMBANANA AND PROCEED STRAIGHT THE SAME ROUTE.		A CYCLE, WE TAKE R522/5 STRAIGHT TO SCABAZINI, PASS VUMA ROPAD, PASS NTABEYENGWE TO INGWAVUMA TAXI RANK
12.4	22079A22079A000	052195 - KWANGWANASE TO SKHEMELELE		
		ANASE TAXI RANK WE TAKE R22/5 WEST ROAD, PASS ZANG 322/5, PASS SCABAZINI, PASS MTIKINI AND SKHEMELELE AI		II, PASS NONDWAYIZA, PASS PHELINDABA CYCLE, PROCEED
12.5	_	052196 - KWANGWANASE TO EPHONDWENI		
	FROM KWANGWA SHANGWANA, MT	ANASE TAXI RANK WE TAKE R22/5 WEST ROAD, PASS PHEI TIKINI, SKHEMELELE, TURN TO D1894, PASS NDABA CLINIC	_INDAB/	A CYCLE, PROCEED STRAIGHT TO R522/5, PASS SCABAZINI, NDWENI MARKET, DIRECT AND RETURN USING THE SAME ROUTE
12.6		052197 - KWANGWANASE TO MBAZWANA		
	FROM KWANGWA VIA GENERAL OF	ANASE TAXI RANK WE TAKE R22/5 WEST ROAD, VIA PHELIN R EGAGASINI, NGUTSHANA PASS MLAMULA, MSELENI HOSI	IDABA (PITAL, N	CYCLE, RETURN LEFT TO R22/0, PASS NSALAMANGA HIGH SCHOOL MBAZWANA TAXI RANK, DIRECT AND RETURN ON THE SAME ROUTE
12.7	22079A22079A000	052198 - KWANGWANASE TO MANZENGWENYA		
	R22/0, PASS KOF MAKATSINI, MAP	I PRIMARY, VILANCE NSALAMANGA HIGH SCHOOL, PASS E	GAGAS	II, KWA-NONDWAYIZA, PASS PHELINDABA CYCLE, TURN LEFT TO SINI, NGUTSHANA, LEFT TO D1849 STRAIGHT TO D1849, PASS JZI AND MANZENGWENYA PRIMARY SCHOOL AND DIRECT AND
12.8	22079A22079A000	052199 - KWANGWANASE TO EMFIHLWENI		
		ANASE TAXI RANK WE TAKE R22/5 WEST ROAD, TURN RIGH STRAIGHT ROAD TO MFIHLWENI ROYAL AND RETURN TO 1) D1881, PASS SHAYIANA HIGH SCHOOL, PASS ZAMALEKA TO ME ROUTE
12.9	22079A22079A000	052200 - KWANGWANASE TO KWAPHUZAMINI		
	SOKA LEZANGON		R, PASS	E, PASS STAR OF THE SEA HIGH SCHOOL NEAR BORDER RIGHT TO NAZARETH CHURCH TEMPLE AND MTHWETHWA OLD SHOP, DUTE

	transport Department: Transport Province of KwaZulu-Natal		GAZETTE LGKZNG34-2023-NOV REGION: ALL
)	Application Number: APP0166013	2)	Gazette Number: LGKZNG34-2023-NOV
3)	Applicant: P NAICKER ID NO. 6911050050089 Association: NORTHERN SUBURBS TAXI ASSOCIATION	4)	Applicant Address: 55 BRIXHAM ROAD ORIENT HEIGHTS PMB 3201
5)	Existing Licence Holder: NOT APPLICABLE ID NO. NOT APPLICABLE	6)	Existing Licence Holder Address: NOT APPLICABLE
7)	Type of application: NEW OPERATING LICENCE	8)	Operating Licence Number: 1252866
))	Vehicle Type: MINIBUS TAXI	10)	1 X 9-16 (SEATED) + 0 (STANDING)
1)	Region: UMGUNGUNDLOVU		
2.1	22067622068T00053103 - NORTHDALE N0.2 - BOMBAY TO FREEDOM S	QUARE TERM	INAL
	INBOUND FROM:GHANDI/ MADURAI-IN MADURAI (KPR0024) TO FREEL	DOM SQUARE	TERMINAL NO2 –OFF CHURCH (KP0001).
	FROM: GHANDI, BOMBAY, CHOTA MOTALA (OLD GREYTOWN), BHAMI	BATHA (GREY	TOWN), CHURCH.
	OUTBOUND FROM: FREEDOM SQUARE TERMINAL NO 2- OFF CHURCH	H (KPC0001) T	O GHANDI/MADURAI-IN MADURAI (KPR0024).
	A CHURCH, GREYTOWN,OLD GREYTOWN, BOMBAY, GHANDI.		
	RESTRICTIONS ONLY OFF-LOADING OF PASSENGERS PERMITTED ALONG GREYTOW OHRTMANN ROAD FROM MANNING AVENUE TO ECHO ROAD. ALONG PERMITTED. SECONDARY ROUTES: BANGALORE: BOMBAY – JAIPUR BOMBAY: GHANDI – SHARJAH BOSHOP: CHURCH -LOOP BRANDAW: BOMBAY – LOTUS CASSIMJEE CHETTY: BOMBAY – NULLAH EAST : CHURCH -LOOP EAST : CHURCH - SHARJAH GHANDI : LONGMARKET – SHARJAH HARDEV JAIPUR JEWIRIAL : BOMBAY – VEERRAPPA JHANSI JINNAH : SHARJAH – SONO KRISHNAN : NULLIAH – LOTUS LAHORE : BOMBAY – MURSORE LOTUS : BOMBAY – HARDEV MANNING: EAST - ORTHMANN MYSORE : LAHORE – OLD GREYTOWN NULLIAH : CHETTY – KRISHNAN OLD GREYTOWN: BOMBAY – MYSORE OLD GREYTOWN: BOMBAY – MYSORE OLD GREYTOWN: BOMBAY – MARDEV SAROJINI: BOMBAY – GHANDI SHARJAH : BOMBAY – GHANDI SONI : JINNAH – SANJEEVI VEERAPPA.		

		transport Department: Transport Province of KwaZulu-Natal	GAZETTE LGKZNG34-2023-NOV REGION: ALL
12.2	22068T22068T00	053102 - NORTHDALE NO.1 - DUNVERIA	TO FREEDOM SQUARE TERMINAL
	INBOUND: BOME	BAY / REGINA TERMINUS – IN BOMBAY (KPR0004) TO FREEDOM SQUARE TERMINAL NO- CHURCH (KPC0001).
	FROM BOMBAY,	REGINA, SPRINGVALE, BOMBAY, CHOT	A MOTALA (OLD GREYTOWN), BHAMBAHTHA (GREYTOWN), CHURCH.
	OUTBOUND: FR	EEDOM SQUARE TERMINAL NO. OFF CH	URCH (KPC0001) TO BOMBAY / REGINA TERMINUS – IN BOMBAY (KPC0001).
	FROM OLD MAR	KET, LANGALIBALELE (LONGMARKET),	MURPHY, CHURCH, BOMBAY, SPRINGVALE, REGINA, BOMBAY.
	ALTERNATIVE R	OUTING.	
	OUTBOUND: A. O	CHURCH, GREYTOWN, OLD GREYTOWN	, BOMBAY, SPRINGVALE, REGINA, BOMBAY.
	RESTRICTIONS.		
	ORHRTMANN RC SECONDARY RC ALLANDALE : KH AMOD : KARACH ARTHUR BOJOO : ALLAN BOMBAY : BOME BOSHOFF : CHU BUTTERFLY DECCAN : DEHL DEHLI EAST : CHURCH FAILSWORTH GINGER : OLD G KARACHI KHAN : ALLAND/ KITTY BOYD LONGMARKET : LOOP: BOSHOP MANCHESTER MANNING : BOS MATTISON NAIDOO : KHAN OHRTHMANN : C OTTOS BLUFF : PASTORAL : BOI ROSEDALE ROYSTON : MAN SIRKHOD : KITT	DAD FROM MANNING AVENUE TO ECHC DUTES: IAN - OLD GREYTOWN II - OLD GREYTOWN DALE - NAIDOO JAY/REGINA TERMINUS - SPRINGVALE RCH -LOOP I - OLD GREYTOWN - LOOP REYTOWN - MANCHESTER ALE _ OLD GREYTOWN EAST - MURPHY -EAST HOP - DHRTMAN - OLD GREYTOWN BREYTOWN - MANNING GREYTOWN - MANNING GREYTOWN - ROYSTON	LONG GREYTOWN ROAD FROM MANCHESTER ROAD TO OLD GREYTOWN ROAD, AND IN ROAD.

	transport Department: Transport Province of KwaZulu-Natal	GAZETTE LGKZNG34-2023-NOV REGION: ALL
12.3 22068T22068T0	0053104 - NORTHDALE N0.3 – BALHAMBRA WAY T	O FREEDOM SQUARE TERMINAL
INBOUND: BOM	BAY/SHAMROCK – IN BOMBAY (KPC0001) TO FRE	EDOM SQUARE TERMINAL NO2 – OFF CHURCH (KPC0001).
	, , , , , , , , , , , , , , , , , , ,	MBRA, NAIDOO, CHOTA MOTALA (OLD GREYTOWN), BHAMBATHA (GREYTOWN).
OUTBOUND: FR	EEDOM SQUARE TERMINAL NO2 - OFF CHURCH	I (KPC0001) TO BOMBAY/SHAMROCK - IN BOMBAY (KPC00031).
FROM OLD MAF BOMBAY.	RKET, LANGALIBALELE (LONGMARKET), MURPH, (CHURCH, BHAMBATHA (GREYTOWN), CHOTA MOTALA (OLD GREYTOWN), NAIDOO,
ALTERNATIVE F	ROUTING.	
OUTBOUND.		
A. CHURCH, GR	EYTOWN, OLD GREYTOWN.	
RESTRICTIONS		
OHRTMANN RO SECONDARY R ADMIRAL AINTREE ALLANDALE : KI AMRITSAR AUGUSTA BALUANDALE : KI AMRITSAR BALUANDALE : KI BOUSTA BALHAMBRA : E BELFORT : BOU BERTHA BOMBAY : BALH BOSHOF: CHUR BOUNDARY : BE DEHLI : BOMBA' DRESDA : JUPIT EAST: CHURCH EAST : CHURCH E	AD FROM MANNING AVENUE TO ECHO ROAD. OUTES: HAN – OLD GREYTOWN IDALE – NAIDOO SOMBAY – BOMBAY INDARY BELFORT – FAIRBREEZE HAMBRA – BALHAMBRA ICH -LOOP ELFORT FAIRBREEZE Y MYSORE FER – NORTHDALE PRIMARY - LOOP IRKET – CHURCH NDARY – HILALAYA HAMBRA – MYSORE RTHA – LARKSPUR CTUS FAIBREEZE 50A – GHANDI ALE – OLD GREYTOWN RTHA GLADIOLA MURPHY – EAST	REYTOWN ROAD FROM MANCHESTER ROAD TO OLD GREYTOWN ROAD AND IN

DM REGINA, OLYMPIA, DECCAN, BALHAMBRA, NAIDOO, CHOTA I'BOUND FROM: FREEDOM SQUARE TERMINAL NO2 –OFF CHUI R00017) DM OLD MARKET, LANGALIBALELE (LONGMARKET), MURPHY, C	EEDOM SQUARE TERMINAL 10OL (KPR0017) TO FREEDOM SQUARE TERMINAL NO2—OFF CHURCH (KPC0001). MOTALA (OLD GREYTOWN), BHAMBATHA (GREYTOWN), CHURCH. RCH (KPC0001) TO REGINA/RESERVOIR – NORTHDALE PRIMARY SCHOOL
DM REGINA, OLYMPIA, DECCAN, BALHAMBRA, NAIDOO, CHOTA I'BOUND FROM: FREEDOM SQUARE TERMINAL NO2 –OFF CHUI R00017) DM OLD MARKET, LANGALIBALELE (LONGMARKET), MURPHY, C	MOTALA (OLD GREYTOWN), BHAMBATHA (GREYTOWN), CHURCH.
TBOUND FROM: FREEDOM SQUARE TERMINAL NO2 –OFF CHUI R00017) DM OLD MARKET, LANGALIBALELE (LONGMARKET), MURPHY, C	
R00017) DM OLD MARKET, LANGALIBALELE (LONGMARKET), MURPHY, C	RCH (KPC0001) TO REGINA/RESERVOIR - NORTHDALE PRIMARY SCHOOL
TAIVIDHA, DEUGAN, OLTIVIPIA, REGINA, RESERVOIR, RETURN F	CHURCH, BHAMBATHA (GREYTOWN), CHOTA MOTALA (OLD GREYTOWN), NAIDOO, REGINA.
ERNATIVE ROUTING	
IBOUND HURCH, NEW GREYTOWN, OLD GREYTOWN.	
RTMAN ROAD FROM MANNING AVENUE TO ECHO ROAD. ALON RMITTED.	OWN ROAD FROM MANCHESTER ROAD TO OLD GREYTOWN ROAD, AND IN G THIS SECTION OF THE ROUTE, THE LOADING OF PASSENGERS IS NOT
ANDALE : KHAN – OLD GREYTOWN JOO : ALLANDALE – NAIDOO SHOP: CHURCH LOOP RA : DECCAN _ LORNELIA	
CCAN : JUDITH – OLYMPIA ESDA : MARION OLYMPIA	
ST : LONGMARKET _ CHURCH SWORTH JTH	
NN : LONGMARKET _ CHURCH) GREYTOWN: MANCHESTER –NEW GREYTOWN NNING: EAST - ORTHMANN	
RNELIA NING: EAST ORTHMANN	
RTHA : MINERVA – MINERVA ERVA	
DOO : KHAN – OLD GREYTOWN RINA	
) GREYTOWN: MANCHESTER – NEW GREYTOWN GINA : RESEVIOR – KNOLL	
	HAMBRA, DECCÁN, OLYMPIA, REGÍNA, RESERVOÍŘ, RETURŇ F ERNATIVE ROUTING "BOUND HURCH, NEW GREYTOWN, OLD GREYTOWN. STRICTIONS Y OFF-LOADING OF PASSENGERS PERMITTED ALONG GREYT ATMAN ROAD FROM MANNING AVENUE TO ECHO ROAD. ALON MINITED. SONDARY ROUTES: ANDALE : KHAN – OLD GREYTOWN JOO : ALLANDALE – NAIDOO SHOP: CHURCH LOOP TA : DECCAN _ LORNELIA HINE SCAN : JUDITH – OLYMPIA SSDA : MARION OLYMPIA SSDA : MARION OLYMPIA SSDA : MARION OLYMPIA SSDA : MARION OLYMPIA HITH ITH ITH ICH _ LONGMARKET _ CHURCH JGREYTOWN: MANCHESTER –NEW GREYTOWN NING: EAST ORTHMANN IGMARKET : MURPHY – EAST INELIA NING: EAST ORTHMANN IGN IGN ING SOO : KHAN – OLD GREYTOWN INA O GREYTOWN : MANCHESTER – NEW GREYTOWN INA O GREYTOWN : MANCHESTER – NEW GREYTOWN INA

	transport Department: Transport Province of KwaZulu-Natal	GAZETTE LGKZNG34-2023-NOV REGION: ALL			
12.5 22068T22068T0	0053107 - NORTHDALE NO.5 – NEWHOLME WAY TO FRE	EEDOM SQUARE TERMINAL			
INBOUND: MAR	S/PLUTO (KPR0016) TO FREEDOM SQUARE TERMINAL	NO2 – OFF CHURCH (KPC0001)			
FROM MARS, B	OMBAY, NEWHOLME, BALHAMBRA, NAIDOO, CHOTA M	DTALA (OLD GREYTOWN), CHURCH			
	EEDOM SQUARE TERMINAL NO2 – OFF CHURCH (KPC				
	RKET, LANGALIBALELE (LONGMARKET), MURPH, CHUR EWHOLME, BOMBAT, BOMBAY, MARS.	CH, BHAMBATHA (GREYTOWN), CHOTA MOTALA (OLD GREYTOWN), NADIOO,			
ALTERNATIVE F	ROUTINGS.				
OUTBOUND: A.	CHURCH, GREYTOWN, OLD GREYTOWN.				
RESTRICTIONS					
	ONLY OFF-LOADING OF PASSENGERS IS PERMITTED ALONG GREYTOWN ROAD FROM MANCHERSTER ROAD TO OLD GREYTOWN ROAD AND IN OHRTMANN ROAD FROM MANNING AVENUE TO ECHO ROAD.				
PLUTO : MARS - BAIJOO : ALLAN BANGALORE : E BEREA : BALHA BOMBAY : KING BOSHOF : CHUR CYPRUS DECCAN : HELE EAST: CHURCH EAST : LONGMA FAILWORTH FIRWOOD : CRE HELENA : DECC KANPUR KHAN : ALLAND KINGSTON OLD GREYTOW MAINING: EAST LONGMARKET : LUCIA : MARTHA LUCKNOW MAGPIE MAINING: EAST MARS MARTHA : LUCI, NUSFAIRO MINERVA: MAR' MYSORE : OLD NAIDOO : KHAN NEWHOLME : BI OLD GREYTOW	HAN -OLD GREYTOWN - TAURUS IDALE : NAIDOO MALBAMBRA - STELLA MBRA - STELLA STON - NEWHOLME ICH - LOOP INA - KINGSTON -LOOP IRKET : CHURCH ISTA - SILVER AN SILVER ALE - OLD GREYTOWN N: MANCHESTER - LOOP -ORTHMANN MURPHY - EAST A - BOMBAY -ORTHMANN A - TULSHI THA - MARTHA GREYTOWN - TULSHI - OLD GREYTOWN OMBAY SILVER N : KHAN - NAIDOO : MANCHESTER - NEW GREYTOWN				

		transport Department: Transport Province of KwaZulu-Natal	GAZETTE LGKZNG34-2023-NOV REGION: ALL
12.6	22068T22068T00	053108 - NORTHDALE NO.6 – KHAN ROAD TO	FREEDOM SQUARE TERMINAL
	FROM: REGINA	SPRINGVALE – IN REGINA (KPR0030) TO FRE	EDOM SQUARE TERMINAL NO2-OFF CHURCH (KPC0001).
	FROM: REGINA,	KHAN, CHOTA MOTALA (OLD GREYTOWN), BH	AMBATHA (GREYTOWN), CHURCH.
	OUTBOUND: FRO	OM FREEDOM SQUARE TERMINAL NO2 - OFF	CHURCH (KPC0001) TO MARS/PLUTO (KPR0016).
	FROM: OLD MAF REGINA.	RKET, LANGALIBALELE LONGMARKET), MURP	Y, CHURCH, BHAMBATHA (GREYTOWN), CHOTA MOTALA (OLD GREYTOWN), KHAN,
	ALTRNATIVE RO	DUTINGS	
	OUTBOUND		
	A. CHURCH, NEV	W GREYTOWN, ROAD, OLD GREYTOWN.	
	RESTRICTIONS		
	OHRTMANN RO/ PERMITTED. SPECIAL ROUTE AGNES AKBAR ALLANDALE: KH. AURORA BAIJOO: ALLANE BOSHOP: CHUR: EAST: CHURCH- EAST: CHURCH-	AD FROM MANNING AVENUE TO ECHO ROAD. S: AN – OLD GREYTOWN DALE – OLD GREYTOWN CH – LOOP –LOOP RKET – CHURCH N – NEHRU LLE – OLD GREYTOWN MURPH EAST r - ORTHMANN N OLD GREYTOWN - SCHEMESTER – NEW GREYTOWN -KNOLL HAN – MATTISON	IEYTOWN ROAD FROM MANCHESTER ROAD TO OLD GREYTOWN ROAD, AND IN ALONG THIS SECTION OF THE ROUTE, THE LOADING OF PASSENGERS IS NOT
12.7		053112 - CHARTER SERVICE	HE PROVINCE OF KWAZULU NATAL ONLY. NO PICKING UP OR SETTING DOWN OF
	PASSENGERS O		

		transport Department: Transport Province of KwaZulu-Natal		GAZETTE LGKZNG34-2023-NOV REGION: ALL
1)	Application Nun	nber: APP0166025	2)	Gazette Number: LGKZNG34-2023-NOV
3)	Applicant: NG Z ID NO. 89061752 Association: IXC		4)	Applicant Address: P O BOX 444 HIGHFLATS 3306
5)	Existing Licence ID NO. 66111302	e Holder: SF ZUKE 67089	6)	Existing Licence Holder Address: KHULUMA C.P SCHOOL P O BOX 444 HIGHFLAT 3306
7)	Type of applicat	ion: RENEWAL AND DECEASED TRANSFER	8)	Operating Licence Number: LGKZN0503000815
9)	Vehicle Type: M	INIBUS	10)	1 X 13 (SEATED) + 0 (STANDING)
11)	Region: HARRY	GWALA		
12.1	22069U22069U00	0051099 - IXOPO TO EMAZABEKWENI		
	IXOPO TO EMAZABEKWENI TURN RIGHT INTO P312 ROAD FROM P 312 ROAD TURN RIGHT INTO P222 ROAD ABOUT 20KM TURN RIGHT INTO P112 ROAD ABOUT 8KM TURN RIGHT INTO A2350 ROAD OR LEFT INTO D960 ROAD.PICKING AND DROPPING PASSENGERS ALONG THE ROUTE. RETUN TO IXOPO USING THE SAME ROUTE.			
12.2	22069U2206A010051101 - IXOPO TO RICHMOND FROM IXOPO TAXI RANK TURN RIGHT INTO P312 AFTER 1KM TURN LEFT INTO R56 CROSSING UMKOMAAS RIVER BRIDGE INTO RICHMOND AND PROCEED TO SHEPTONE STREET AND NELSON STREET TAXI RANKS. NO PICKING AND DROPPING PASSENGERS ALONG THE ROUTE. RETURN TO IXOPO USING THE SAME ROUTE.			
12.3		0051093 - IXOPO TO UMZIMKULU		
				2408 ROAD AND TURN RIGHT INTO P5–1 ROAD AND PROCEED AND ALONG THE ROUTE. RETURN ROUTE TO IXOPO USING THE SAME

		transport Department: Transport Province of KwaZulu-Natal		GAZETTE LGKZNG34-2023-NOV REGION: ALL
1)	Application Nun	nber: APP0166028	2)	Gazette Number: LGKZNG34-2023-NOV
3)	Applicant: NG Z ID NO. 89061752 Association: IXC		4)	Applicant Address: P O BOX 444 HIGHFLATS 3306
5)	Existing Licence ID NO. 66111302	e Holder: SF ZUKE 267089	6)	Existing Licence Holder Address: KHULUMA C.P SCHOOL P O BOX 444 HIGHFLAT 3306
7)	Type of applicat	ion: RENEWAL AND DECEASED TRANSFER	8)	Operating Licence Number: LGKZN0503000784
9)	Vehicle Type: M	INIBUS	10)	1 X 15 (SEATED) + 0 (STANDING)
11)	Region: HARRY	GWALA		
12.1	22069U2206A010051101 - IXOPO TO RICHMOND FROM IXOPO TAXI RANK TURN RIGHT INTO P312 AFTER 1KM TURN LEFT INTO R56 CROSSING UMKOMAAS RIVER BRIDGE INTO RICHMOND AND PROCEED TO SHEPTONE STREET AND NELSON STREET TAXI RANKS. NO PICKING AND DROPPING PASSENGERS ALONG THE ROUTE. RETURN TO IXOPO USING THE SAME ROUTE.			
12.2	22069U22069U00	0051097 - IXOPO TO MADZIKANE		
	P122 ROAD AND PASSENGERS),	6KM INTO P46 ROAD TO P8-3 ROAD TURN LEFT FROM F	P89 ROAD IN	O P231 ROAD ABOUT 30KM ON THE P231 ROAD TURN LEFT INTO NTO CREIGHTON VILLAGE (PICKING AND DROPPING OF G AND DROPPING PASSNGERS ALONG THE ROUTE. RETURN TO
12.3	22069U22069U00	0051091 - IXOPO TO BLAZIUS STORE		
		XI RANK, TURN RIGHT INTO P 312, TURN LEFT TO P23-1 ASSENGERS AND RETURN TO IXOPO TAXI RANK USING		DONNYBROOK VILLAGE TO BLAZIUS STORE, WITH PICKING & ROUTE.
12.4	22069U22069U00	0051096 - IXOPO TO LUFAFA		
		XI RANK TURN RIGHT INTO P23–1 ROAD AFTER 15KM TI 10 INTO LUFAFA. PICKING AND DROPPING PASSENGERS		INTO D64 ROAD AND ALTERNATIVE ROAD INTO LUFAFA A3394, E ROUTE. RETURN TO IXOPO IS THE SAME ROUTE.
12.5	22069U22069U00	0051095 - IXOPO TO HLANGANANI		
		XI RANK TURN RIGHT INTO P312 ROAD AFTER 1 KM TUF 307,P114,D295. PICKING AND DROPPING OF PASSENGEF		

		transport Department: Transport Province of KwaZulu-Natal		GAZETTE LGKZNG34-2023-NOV REGION: ALL
1)	Application Nun	nber: APP0165777	2)	Gazette Number: LGKZNG34-2023-NOV
3)	Applicant: MM E ID NO. 48072102 Association: EN		4)	Applicant Address: P.O BOX 617 HILLCREST 3650
5)	Existing Licence ID NO. 47101058	e Holder: SC DLADLA 366081	6)	Existing Licence Holder Address: P O BOX 617 HILLCREST KWAZULU NATAL 3650
7)	Type of applicat	ion: DECEASED TRANSFER	8)	Operating Licence Number: LGKZN1503002884
9)	Vehicle Type: M	INIBUS	10)	1 X 15 (SEATED) + 0 (STANDING)
11)	Region: DURBA	N WEST		
12.1	2206RK21004R00050310 - EMBO TO PINETOWN FROM GCWENSA STORE TAXI RANK EMBO TURN LEFT VIA RUSSIA ROAD, TURN AROUND BACK TO TWINS ROAD (D1665), TURN RIGHT INTO MALINGA ROAD, TURN AROUND BACK TO TWINS ROAD, TURN LEFT INTO DEWLA ROAD, TURN AROUND BACK TO TWINS ROAD, TURN RIGHT INTO FISCHER ROAD, TURN AROUND BACK TO TWINS ROAD, TURN LEFT INTO DEWLA ROAD, TURN AROUND BACK TO TWINS ROAD, TURN RIGHT INTO FISCHER ROAD, TASS ABAMBO SCHOOL ROAD, INHLANGO SCHOOL, TURN RIGHT INTO INANDA ROAD (M33) TO KLOOF TAXI RANK DROP AND PROCEED TURN LEFT INTO OLD MAIN ROAD (R103) TURN LEFT INTO M13 AND PROCEED, JOIN M33 INTO VILLAGE ROAD (KLOOF)(M39) TURN RIGHT INTO M13, LEFT INTO OLD MAIN ROAD, THEN RIGHT INTO ANDERSON ROAD INTO TAXI RANK AND RETURN ALONG THE SAME ROUTE IN REVERSE, 1.2, FROM EMBO (ETHAFENI STORE TAXI RANK) TO PINETOWN FROM ETHAFENI STORE TAXI RANK AND RETURN RIGHT INTO ROAD F, JOIN ROAD E.D.E, TURN LEFT INTO MARION ROAD, LEFT INTO ELIZABETH ROAD, RIGHT INTO HAYLETT ROAD, LEFT INTO WESTRIDING ROAD, RIGHT INTO INANDA ROAD (M33), TURN LEFT INTO OLD MAIN ROAD HILLCREST (R103) DROP OFF, TURN LEFT INTO M13 PROCEED, JOIN M33 INTO VILLAGE ROAD (KLOOF), M39 TURN RIGHT INTO M13, TURN LEFT INTO OLD MAIN ROAD PINETOWN, RIGHT INTO ANDERSON ROAD INTO TAXI RANK AND RETURN ALONG THE SAME ROUTE IN REVERSE.1.3. FROM EMBO (PHOSHANE JUNIOR PRIMARY) TO PINETOWN FROM PHOSHANE JUNIOR PRIMARY SCHOOL TAXI RANK EMBO, TURN RIGHT INTO PARTNER ROAD (ROAD A), INTO AND ALONG BENARS ROAD TO BOTHAS HILL. INTO AND ALONG OLD MAIN ROAD (R103) TO HILLCREST INTO M13 AND PROCEED TO KLOOF DROP OFF AND ALONG BENARS ROAD TO DINETOWN, LEFT INTO OLD MAIN ROAD (R103) TO HILLCREST INTO M13 AND PROCEED TO ALONG PHETURN ALONG THE SAME ROUTE IN REVERSE.			
12.2	FROM EMBO LC ROAD, RIGHT IN ROAD TURN AR	TO BRACKENHILL ROAD, RIGHT INTO INANDA ROAD OUND AT FOREST VIEW PRIMARY SCHOOL BACK TO) (M33), LEFT IN C KING GEORGE	DWN TO WATERFALL TAXI RANK, WATERFALL, LEFT INTO FISCHER TO LINK ROAD, TAKE LEFT KING GEORGE AVENUE, RIGHT RIDGE AVENUE, LEFT INTO BRIDLE ROAD BECOMING KLOOF FALLS & KLOOF JUNIOR SCHOOL AND RETURN ALONG THE SAME ROUTE

		transport Department: Transport Province of KwaZulu-Natal		GAZETTE LGKZNG34-2023-NOV REGION: ALL
1)	Application Nun	nber: APP0166031	2)	Gazette Number: LGKZNG34-2023-NOV
3)	Applicant: HE M ID NO. 90080758 Association: ME		4)	Applicant Address: PO BOX 207 MBAZWANA 3974
5)	Existing Licence ID NO. NOT APP	Holder: NOT APPLICABLE	6)	Existing Licence Holder Address: NOT APPLICABLE
7)	Type of applicat	ion: NEW OPERATING LICENCE	8)	Operating Licence Number: NOTAVAILABLE
))	Vehicle Type: M	INIBUS	10)	1 X 15 (SEATED) + 0 (STANDING)
11)	Region: UMKHA	NYAKUDE		
12.1	22079A11008Z10	151378 - MBAZWANA TO JOHANNESBURG		
	FROM MBAZWAI N2 NORTH VIA P TRICHARDT VIA WALMARUS STF	HONGOLA VIA TSHELEJUBA HOSPITAL, VIA N KING ROASE VIA LESLEY, VIA SPRINGS VIA B LEET AND TURN TO WANDERERS STREET TO	AHAMBA AND THE EN	STRAIGHT ONTO R522/58 VIA NKONKONI AND TURN RIGHT ONTO D OF N2/START N17 VIA EMELO PROCEED TO N17 BETHAL VIA N, TAKE COMMERCIAL STREET STRAIGHT AND RIGHT TO NO 1 AND RETURN THE SAME WAY.
12.2		0053141 - MBAZWANA TO UMKUZE		
		NA TAXI RANK TO MKHUZE TAXI RANK, TURN	RIGHT AND TURN LEF	T TO D234 ALONG TO MKHUZE.
12.3		0053138 - MBAZWANA TO MANGUZI		
12.4		NA TAXI RANK TO MANGUZI TAXI RANK, TURN 2053145 - MBAZWANA TO SODWANA BAY	NRIGHT TO R22 ALONG	TO MANGUZI TAXI RANK AND RETURN TO THE SAME ROUTE.
12.4				
		NA TAXI RANK, TURN LEFT TO AN UNNUMBER		A
12.5	22079A2206LS10	053130 - MBAZWANA TAXI RANK TO DURBAN		
		K TURN LEFT TO R22 ALONG N2 DIRECT TO T R102 DROP THE PASSENGER AT YMCA	TURN LEFT TO M41 ALC	ONG TURN LEFT TO M4 ALONG TURN RIGHT TO M17 W GRAY ROAD
12.6	22079A2206YH10	0053147 - FROM MBAZWANA TAXI RANK TO PO	OINT WITHIN THE PRO	/INCE OF KZN ONLY.NO PICKING UP OR SETTIGN DOWN OF
40.7	PASSENGERS E			
12.7		053136 - MBAZWANA TO MTUBATUBA NA TAXI RANK TO MTUBATUBA TAXI RANK, TU	JRN LEFT TO R22 ALON	NG TO R543 TURN LEFT TO N2 AND LEFT TO SOMKHELE ROAD TO
12.8		053134 - MBAZWANA TO MSELENI HOSPITAL		
	FROM MBAZWAI		RIGHT TO R22 ALONG T	FURN RIGHT TO D 1885 TO MSELENI HOSPITAL AND RETURN TO
12.9	22079A2207TM1	0053140 - MBAZWANA TO HLUHLUWE		
	FROM MBAZWA	NA TAXI RANK TO HLUHLUWE TAXI RANK : TU	IRN LEFT INTO R22 ALC	ONG HLUHLUWE TAXI RANK.
12.10	22079A2207XJ10	053132 - 2. FROM MBAZWANA TAXI RANK EMI	PANGENI TAXI RANK.	
) R22, THEN LEFT INTO N2 PROCEED ALONG ROAD AND TURN LEFT INTO EMPANGENI TA		R102, THEN LEFT INTO TANNER ROAD AND TURN RIGHT AND
12.11	FROM MBAZWAI		AND RIGHT INTO BULLI	UHLUWE TURN LEFT INTO N2 PASS MTUBATUBA, THEN TURN ON BOULEVARD AND THAN TURN RIGHT INTO KRUGER RAND IGERS USING THE SAME ROUTES.
12.12	FROM MBAZWAI INTO R522/58 PA TSHELEJUBA HO	SS JOZINI OLD SHOPPING CENTRE, NKONKO	ONI PROCEED AND RIG HE END N2 THAN JOIN	RAIGHT JOIN P449 PROCEED PASS JOZINI MALL, THEN TURN LEFT HT INTO N2 NORTH STRAIGHT UP TO PHONGOLA PASS N17 PASS ERMELO TURN RIGHT INTO N11 PASS HEDRIN UP TO TES.
12.13	FROM APPROVE STRAIGHT TURN			IOAD TURN LEFT MBUZINI ROAD D2054 DROP/PICK ALONG DP/PICK PROCEED STRAIGHT TO MANYAMPISI AND RETUN ON THE
12.14	FROM APPROVE	84 - MBAZWANA TO NTSHONGWE ED TAXI RANK MBAZWANA INTO LEFT P748 TH IONGWE AND RETURN ON THE SAME ROUTE		ROAD INTO P447 PROCEED ALONG DROP/PICK STRAIGHT TO T- SSENGERS.
12.15	FROM MSELENI	33 - MSELENI HOSPITAL TO NTSHONGWE HOSPITAL RANK D1885 TURN LEFT R22 ROAE JUNCTION NTSHONGWE AND RETURN ON TH		44 DROP/PICK ALONG PASS VIMBUKHALO SCHOOL PROCEED VERSE WITH PASSENGERS.
12.16	FROM APPROVE RIGHT T-JUNCTI			ROAD INTO P447 PROCEED ALONG DROP/PICK STRAIGHT TO PROCEED ALONG DROP/PICK TO MANABA STORE AND RETURN ON
12.17		31 - MSELENI TO MTHUNZINI HOSPITAL RANK D1885 INTO RIGHT THROUG	H CIRCLE L1378 PROC	EED ALONG DROP/PICK STRAIGHT PASS ESIZOFIKA PRIMARY



		transport Department: Transport Province of KwaZulu-Natal		GAZETTE LGKZNG34-2023-NOV REGION: ALL
1)	Application Nun	nber: APP0165789	2)	Gazette Number: LGKZNG34-2023-NOV
3)	Applicant: SS K ID NO. 60083008 Association: OS		4)	Applicant Address: P.O BOX 51639 OSIZWENI 2952
5)	Existing Licence ID NO. 54020652	e Holder: BP KGOSI 296082	6)	Existing Licence Holder Address: P O BOX 51639 OSIZWENI NEWCASTLE KWAZULU- NATAL 2952
7)	Type of applicat	ion: DECEASED TRANSFER AND NEW OPERATING	8)	Operating Licence Number: LGKZN0103000001
9)	Vehicle Type: M	INIBUS	10)	1 X 15 (SEATED) + 0 (STANDING)
11)	Region: AMAJUI	ВА		
12.1	 2100F52100F500047716 - OSIZWENI TO NEWCASTLE (A) OSIZWENI TAXI ASSOCIATION ROUTES TO NEWCASTLE STARTING POINTS 1. FROM SECTION C OSIZWENI (BOB'S SHOPPING COMPLEX). (A) TURN LEFT TO KHUZANI SHOPPING COMPLEX ON THE INTERSECTIONTURN LEFT TO MSOMI, PROCEED AND TURN RIGHT TO MAKHANYA ROAD, PROCEED TILL INTERSECTION AND TURN RIGHT FIVE STAR SHOPPINGCENTRE, TURN LEFT TO XOLANI HIGH SCHOOL ROAD, PROCEED TILLINTERSECTION AND TURN RIGHT TO EMPOMPINI CENTRE THEN TURNLEFT TO (R34) NEWCASTLE ROAD. (B) TURN RIGHT TO LONG HOMES AREA, PROCEED AND TURN LEFT TO TOPRANK,PROCEED UITIL VALLEY CAFE INTERSECTION AND TURN RIGHT POLICE STATION ROAD AND ON THE INTERSECTION TURN LEFT TO WARD SIX, ZAMAZAMA, PROCEED TILL MAKHASANA INTERSECTION AND TURN RIGHT POLICE STATION ROAD AND ON THE INTERSECTION TURN LEFT TO WARD SIX, ZAMAZAMA, PROCEED TILL MAKHASANA INTERSECTION AND TURN RIGHT POLICE STATION ROAD AND ON THE INTERSECTION TURN LEFT TO WARD SIX, ZAMAZAMA, PROCEED TILL MAKHASANA INTERSECTION AND TURN RIGHT POLICE STATION ROAD AND ON THE INTERSECTION TURN LEFT TO MARD STREET FORD. (C) PROCEED AND TURN LEFT TO EMPOMPINI, TURN LEFT TO TOP RANK, PROCEED TILL VALLEY CAFE INTERSECTION, PROCEEDTILL EGAGASINI GENERAL DEALER, PHUMLA MQASHI GENERAL DEALER,MAKHASANA GENERAL DEALER PROCEED AND TURN LEFT TO EMPOMPINIAREA AND TURN LEFT TO (R34)NEWCASTLE ROAD. TO NEWCASTLE (A) PROCEED FROM MATHUKUSA INTERSECTION WITH (R34) NEWCASTLEROAD TILL N11 (NATIONAL ROAD)TURN TO LEFT TO N11 THEN TURNRIGHT TO LADYSMITH ROAD, ALLEN STREET AND TURN LEFT TOKIRKLAND STREET TURN RIGHT TO VOORTREKKER AND TO TONEWCASTLE TERMINUS AN RETURN. (B) PROCEED FROM MATHUKUSA INTERSECTION WITH (R34) NEWCASTLEROAD TILL INTERSECTION TURN RIGHT TO N11 (NATIONAL ROAD) ANDPROCEED FROM MATHUKUSA INTERSECTION WITH (R34) NEWCASTLEROAD TILL INTERSECTION TURN RIGHT TO N11 (NATIONAL ROAD) ANDROCEED FROM MATHUKUSA INTERSECTION WITH (R34) NEWCASTLEROAD TILL INTERSECTION TURN RI			

		transport Department: Transport Province of KwaZulu-Natal		GAZETTE LGKZNG34-2023-NOV REGION: ALL	
1)	Application Nun	nber: APP0165792	2)	Gazette Number: LGKZNG34-2023-NOV	
3)	Applicant: SS K ID NO. 60083008 Association: OS		4)	Applicant Address: P.O BOX 51639 OSIZWENI 2952	
5)	Existing Licence ID NO. 54020652	e Holder: BP KGOSI 296082	6)	Existing Licence Holder Address: P O BOX 51639 OSIZWENI NEWCASTLE KWAZULU- NATAL 2952	
7)	Type of applicat	tion: DECEASED TRANSFER AND NEW OPERATING	8)	Operating Licence Number: LGKZN0103000689	
9)	Vehicle Type: M	INIBUS	10)	1 X 14 (SEATED) + 0 (STANDING)	
11)	Region: AMAJU	BA			
12.1	2202BS2100F500	0050319 - OSIZWENI TO NEWCASTLE			
	FROM SECTION	C OSIZWENI (BOB?S SHOPPING COMPLEX).			
	ROUTES				
	 (A) TURN LEFT TO KHUZANI SHOPPING COMPLEX ON THE INTERSECTION TURN LEFT TO MSOMI, PROCEED AND TURN RIGHT TO MAKHANYA ROAD, PROCEED TILL INTERSECTION AND TURN RIGHT TO FIVE STAR SHOPPING CENTRE, TURN LEFT TO XOLANI HIGH SCHOOL ROAD, PROCEED TILL INTERSECTION AND TURN RIGHT TO EMPOMPINI CENTRE THEN TURN LEFT TO (R34) NEWCASTLE ROAD. (B) TURN RIGHT TO LONG HOMES AREA, PROCEED AND TURN LEFT TO TOP RANK, PROCEED UNTIL VALLEY CAFÉ INTERSECTION AND TURN RIGHT TO POLICE STATION ROAD AND ON THE INTERSECTION TURN LEFT TO TOP RANK, PROCEED UNTIL VALLEY CAFÉ INTERSECTION AND TURN RIGHT TO POLICE STATION ROAD AND ON THE INTERSECTION TURN LEFT TO TOP RANK, PROCEED UNTIL VALLEY CAFÉ INTERSECTION AND TURN RIGHT TO POLICE STATION ROAD AND ON THE INTERSECTION TURN LEFT TO (R34) NEWCASTLE ROAD. (C) PROCEED AND TURN LEFT TO EMPOMPINI, TURN LEFT TO TOP RANK, PROCEED TILL VALLEY CAFÉ INTERSECTION, PROCEED TILL EGAGASINI GENERAL DEALER, PHUMLA MQASHI GENERAL DEALER, MAKHASANA GENERAL DEALER, PROCEED AND TURN LEFT TO EMPOMPINI AREA AND TURN RIGHT TO TOP RANK, PROCEED TURN LEFT TO EMPOMPINI AND TURN RIGHT TO TOP RANK, PROCEED TILL VALLEY CAFÉ INTERSECTION, PROCEED TILL EGAGASINI GENERAL DEALER, PHUMLA MQASHI GENERAL DEALER, MAKHASANA GENERAL DEALER, PROCEED AND TURN LEFT TO EMPOMPINI AREA AND TURN LEFT TO (R34) NEWCASTLE ROAD. 				
	TO NEWCASTLE				
	A) PROCEED FR TO LADYSMITH AND RETURN.	OM MATHUKUSA INTERSECTION WITH (R34) NEWCASTLE R ROAD, ALLEN STREET AND TURN LEFT TO KIRKLAND STREI	OAD TIL ET TURN	L N11 (NATIONAL ROAD) TURN TO LEFT TO N11 THEN TURN RIGHT I RIGHT TO VOORTREKKER ROAD AND TO NEWCASTLE TERMINUS	
	PROCEED TILL T ROAD, ALLEN S TERMINUS AND	THE LEFT OFF-RAMP TO ALBERT WESSEL DRIVE AND PROC	EED TO	L INTERSECTION TURN RIGHT TO N11 (NATIONAL ROAD) AND THE THIRD INTERSECTION AND TURN RIGHT TO LADYSMITH EET, TURN RIGHT TO VOORTREKKER ROAD TO NEWCASTLE	
12.2	FROM TERMINU OFF-RAMP AND LANGSNEK STR STANDERTON (I AND PROCEED NIGEL, R51 TO S SECOND AVENU AND TURN RIGH RIGHT TO PAUL AND TURN RIGH AND TURN LEFT STREET AND TU	TURN LEFT TO N11 (NATIONAL ROAD) TO VOLKSRUST (NO EET, VOLKSRUST. PROCEED TILL JOUBERT STREET AND TI NO PICKING UP OR DROPPING OFF IN STANDERTON). PROU TILL LOMBARD STREET AND TURN LEFT TO N17 AND TURN LEF PRINGS, PROCEED AND TURN LEFT TO N17 AND TURN LEF IE TURN RIGHT TO SPRINGS TAXI RANK (DORO POF ON FOR IT TO SECOND STREET AND TURN LEFT TO FOURTH AVENU KRUGER AND TURN LEFT TO MAIN REEF ROAD AND TURN IT TO BENONI STATION TAXI RANK. FROM BENONI STATION TO LANCASTER ROAD, TURN RIGHT TO BIRMINGHAM ROA	PICKING JRN LEF CEED TII BERG (N T TO R2 RWARD & JE AND F LEFT TO TAXI RA D TURN IS ROAL	LAND STREET AND TURN LEFT TO ALLEN STREET. PROCEED TILL UP OR DROPPING OFF IN VOLKRUST). FROM N11 PROCEED TILL T TO DAN PIENAAR STREET AND TURN RIGHT TO R23 TO L BOTHA STREET, STANDERTON. PROCEED TILL HANDEL STREET 0 PICKING UP OR DROPPING OFF IN HEIDELBERG), PA2 PAST 9 TO SPRINGS AND TURN LEFT TO ERMELO ROAD. PROCEED TILL IOURNEY ONLY). FROM THERE TURN RIGHT TO FIRST STREET PROCEED TILL R29. PROCEED TILL R51 TO BENONI AND TURN WILSTEARD AVENUE AND TURN LEFT TO HARPUR EVE STREET INK TURN TO LUTON ROAD AND TURN RIGHT TO LIVERPOOL ROAD RIGHT TO LINCOLN STREET TURN LEFT TO COMMISSIONER 0 AND TURN RIGHT TO R23 TO HEIDELBERG, RETURN VIA SAME	

	Department: Transport Province of Kwa			GAZETTE LGKZNG34-2023-NOV REGION: ALL
1)	Application Number: APP0166048		2)	Gazette Number: LGKZNG34-2023-NOV
- /	Applicant: NN DLAMINI ID NO. 7602021910084 Association: AMANGWE-BHEKUZUL	U TAXI ASSOCIATION	4)	Applicant Address: P.O BOX 66170 ESTCOURT 3310
	Existing Licence Holder: FE DLAMIN ID NO. 4606150431088	I	6)	Existing Licence Holder Address: P O BOX 66170 ESTCOURT
ý 9)	Type of application: DECEASED TRA	NSFER	8) 10)	3310 Operating Licence Number: LGKZN0303000607 1 X 15 (SEATED) + 0 (STANDING)
11) 12.1	MOTEL A1310 NKOMAKAZINI VIA BLOSE BONKUHLE HIGH SCHOOL, BATA CO G TOBROOMCLIFFE TO ALEXANDR STRE	ROAD P10 VIA VOVAY ROAD A1308, G E D1252, MJWAELI & MOYENI D214, DL O TO KWAMDAKANE, LINDOKUHLE ST ET INTO TAXI RANK. FROM ESTCOURI G AND PICKING UP AT JAFTA STORE,	ANGAL DRE, J TOW LINDO	ROADA1307, EMANGWENI ROAD L468, NKOMOKAZINI ROAD D1252. AIA STORE, CHOTHWANE PRIMARY SCHOOL, MDUNTSHINI, AFTA STORE, MAYISELA BOTTLE STORE GO TO P10 IN PICK UP AT TAXI RANK , ALEXANDRA STREET, JOIN P10 TO KUHLE, BATA CO, JOINP214 MOYENI, BONOKUHLE, MJWAYELI,
12.2	2202EN2202EN00053932 - CHARTER SE	RVICE		
12.3	2202EN2202EN00053909 - LOSKOP TO P FROM AMANGWE TRIBAL COURT (TAXI	EMMAUS RANK), TAKE LEFT TO P10, LOADING A	AND O	PICKING UP OR SETTING DOWN OF PASSENGERS EN ROUTE.
12.4	EMMAUS TAKE P1752, TURN RIGHT TO 2202EN2202EN00053916 - MNGONYANE	P10, STRAIGHT TO AMANGWE TRIBAL	COUF	
12.5	BATA SHOE COMPANY, LINDOHUHLE S STREET AND ENTER ESTCOURT TAXI F	TORE, JAFTER STORE, ROSEDALE DE RANK AND RETURN ALONG THE SAME	YCOA	T, TESION, MERLY JOIN BROOMDIFF ROAD TO ALEXANDRA
12.5		L COURT TURN LEFT TO JOIN D128, TU U STORE AND TURN LEFT TO JOIN R6		IGHT TO CHURIC, SAVEMORE, BONKHULE HIGH SCHOOL, ADING AND OFF LOADING AT NESS HOTEL, CHAMPAGNE SPORT,
12.6	2202EN2202EN00053917 - NGONYAMEN FROM NGONYAMENI TAKE D1252, TUR BOTTLE STORE, TURN RIGHT TO P10, (II TO ESTCOURT N LEFT TO VOVAYI ROAD, LOADING PA DFFLOADING PASSENGERS, PASS BAT	A SHO	IGERS AT KWAMTHEMBU STORE, MNGUNI STORE, PASS MAYISELA DE COMPANY, LINDOKUHLE STORE, JAFTER STORE, ROSEDALE, TOWARDS TAXI RANK, OFFLOADING, LOADING PASSENGERS AND
12.7	SCHOOL, CLINIC, TURN RIGHT JOIN P2 KWAMKHWANAZI STORE, NEW CANAAI TURN RIGHT TO MAHLUBI HIGH SCHOO EPHANGWENI AND BACK JOIN P10, AG PASSENGERS, TURN TO P10, MOORLE HARDING STREET TO ESTCOURT HOSI	AM, TURN RIGHT D75 COTINA, PICK UF AM, TURN RIGHT D75 COTINA, PICK UF SKHAKHANE STORE, BHEKUZULU P N SCHOOL, PASS ROSEDALE, TURN LE DL, LOADING AND OFF-LOADING PASS AIN LOADING AT ENNERSDALE, TURN GH, JOIN BROOMCLIFF ROAD, TONGA PITAL, TURN TO ESTCOURT TAXI RANI FT TO ALEXANDRA STREET, JOIN BRC	RIMAF EFT JC ENGEI RIGH1 AT MA AT MA	SENGERS AND OFF LOADING PASSENGERS AT TATAZELA HIGH YY SCHOOL, JOIN LOMODE ROAD 1384/5, PICK UP PASSENGERS AT IN P10, PICK UP AT DRYCOTT STORE, EMKHUNJINI AND TENSION, RS, TURN BACK TO P10, TURN RIGHT TO JOIN BHONDWE TO SATABANE STORE, LOADING AND OFF-LOADING ISONITE, TURN RIGHT , JOIN ALEXANDRA STREET, TURN RIGHT TC K UP PASSENGERS AND LOADING PASSENGERS. JIFFE ROAD, TURN RIGHT TO JOIN P10, NO PICKING UP
12.8	2001A12202DH10053910 - LOSKOP TO L FROM AMANGWE TRIBAL COURT (TAXI (WINTERTON), TURN RIGHT STRAIGHT	ADYSMITH RANK), TAKE LEFT JOIN P10, PROCEE TO LADYSMITH, OFFLOADING PASSEI	GERS	AAIGHT, TAKE RIGHT JOIN R600, STRAIGHT TO SPRINGFIELD S, LOADING AND RETURN, STRAIGHT TO WINTERTON, TAKE DURT TAXI RANK, PICK UP PASSENGERS AND OFFLOADING
12.9	2001A12202ER10053911 - LOSKOP TO E	RANK), TAKE LEFT JOIN P10, LOADING		TURN RIGHT TO R600, STRAIGHT PASS WINTERTON, NO LOADING
	RESTRICTION. FROM BERGVILLE, NO LOADING PASSE TRIBAL COURT (TAXI RANK).	ENGERS, TAKE SPRINGFIELD ROAD TO) WINT	ERTON, BACK TO R600, TURN LEFT TO P10 BACK TO AMANGWE
12.10	2202EN2202EN00053913 - WHITE MOUN FROM WHITE MOUNTAIN POLICE STAT SCHOOL, TURN RIGHT TO P10 TENSIOI	ON, TAKE P28, LOADING PASSENGER	S THE D TO A	RE, DRIVE THROUGH BHEKUZULU AREA, PASS TATAZELA HIGH ALEXANDRA STREET, TOWARDS TAXI RANK, LOADING
12.11	PASSENGERS AND RETURN. 2001A12202EF00053914 - LOSKOP TO V FROM AMANGWE TRIBAL COURT (TAXI		AND	OFF LOADING, TURN RIGHT TO R600, STRAIGHT TO WINTERTON,

	24	transpart	0 A 75775
M		transport Department:	GAZETTE
2		Transport	LGKZNG34-2023-NOV
	ASSESSME	Province of KwaZulu-Natal	REGION: ALL
12.12	2202EN2202EN0	0053915 - NKOMOKAZINI TO ESCOURT	
	STORE, ROSED		O P10, OFFLOADING PASSENGERS, BATA SHOE COMPANY, LINDOKUHLE STORE, JAFTER DIN BROOMCLIFF ROAD TO ALEXANDRA STREET TOWARDS TAXI RANK, OFFLOADING, E ROUTE.
12.13	2001A12202EN1	0053918 - ROSEDALE TO ESTCOURT	
			TO P10, PASS DRYCOTT, TENSION, MORLEGH, JOIN BROOMCLIFF ROAD TO ALEXANDRA PASSENGERS AND RETURN ALONG THE SAME ROUTE.
12.14	2202EN2202EN0	0053919 - KWAVALA TO ESTCOURT	
	P10, OFFLOADIN	NG PASSENGERS, NO LOADING PASSEN LEGH, JOIN BROOMCLIFF ROAD TO ALEX	TO JOIN D1252, BUTHELEZI GARAGE, PICK UP PASSENGERS AND LOADING TURN RIGHT JOIN IGERS AT BATA SHOE COMPANY, LINDOKUHLE STORE, JAFTER STORE, ROSEDALE, DRYCOTT, KANDRA STREET TOWARDS TAXI RANK, OFFLOADING, LOADING PASSENGERS AND RETURN
12.15		0053920 - MADOLOBHENI TO ESTCOURT	
	MYANGWENI, EL LOADING TURN STORE, ROSED LOADING PASSI	MADOLOBHENI, KWAVAL, MANDABENI, N RIGHT JOIN P10, OFFLOADING PASSEN ALE, DRYCOTT, TENSION, MORLEGH, JO ENGERS AND RETURN ALONG THE SAMI	WQANE, SIMANGAMEHLO, LOADING PASSENGERS THERE, PASS HADEBE STORE, MAGQAWE, MADIPHINI, TURN RIGHT TO JOIN D1252, BUTHELEZI GARAGE, PICK UP PASSENGERS AND GERS, NO LOADING PLASSENGERS AT BATA SHOE COMPANY, LINDOKUHLE STORE, JAFTEER DIN BROOMCLIFF ROAD TO ALEXANDRA STREET TOWARDS TAXI RANK, OFFLOADING, E ROUTE.
12.16		0053921 - MANDEBENI TO ESTCOURT	
	OFFLOADING PA	ASSENGERS, NO LOADING PASSENGERS	1252, BUTHELEZI GARAGE, PICK UP AND LOADING PASSENGERS, TURN RIGHT JOIN P10, S AT BATA SHOE COMPANY, LINDOKUHLE STORE, JAFTER STORE, ROSEDALE, DRYCOTT, KANDRA STREET TOWARDS TAXI RANK OFFLOADING, LOADING PASSENGERS AND RETURN
12.17	2202EN2202EN0	0053922 - MAKEKENI TO ESTCOURT	
	JOIN P10, OFFLO DRYCOTT, TENS RETURN AND R	DADING PASSENGERS, NO LOADING PAS SION, MORLEGH, JOIN BROOMCLIFF RO/ ETURN ALONG THE SAME ROUTE.	D1252, BUTHELEZI GARAGE, PICK UP PASSENGERS AND LOADING PASSENGERS, TURN RIGHT SSENGERS AT BATA SHOE COMPANY, LINDOKUHLE STORE, JAFTER STORE, ROSEDALE, AD TO ALEXANDRA STREET TOWARDS TAXI RANK, OFFLOADING, LOADING PASSENGERS AND
12.18		0053923 - NGODINI TO ESTCOURT	
	TURN RIGHT JO	IN P10, OFFLOADING PASSENGERS, NO YCOTT, TENSION, MORLEGH, JOIN BROC	HT TO JOIN D1252, BUTHELEZI GARAGE, PICK UP PASSENGERS AND LOADING PASSENGERS, LOADING PASSENGERS AT BATA SHOE COMPANY, LINDOKUHLE STORE, JAFTER STORE, DMCLIFF ROAD TO ALEXANDRA STREET TOWARDS TAXI RANK, OFFLOADING, LOADING
	MOERIGH, TENS	SION, DRYCOTT, ROSEDALE, JAPHTAR S	RA STREET, JOIN BROOMCLIFF ROAD, TURN RIGHT JOIN P10, NO PICKING PASSENGERS AT STORE, BATA SHOE COMPANY, TURN LEFT JOIN D1252, PICK UP PASSENGERS AND , MADIPHINI TO NGODINI. (TO PROVIDE A RANK PERMIT)
12.19		0053924 - NYEZANE TO ESTCOURT	
	OFFLOADING P	ASSENGERS, NO LOADING PASSENGERS .EGH, JOIN BROOMCLIFF ROAD TO ALEX	IT TO JOIN D1252, BUTHELEZI GARAGE, LOADING PASSENGERS, TURN RIGHT JOIN P10, S AT BATA SHOE COMPANY, LINDOKUHLE STORE, JAFTER, STORE, ROSEDALE, DRYCOTT, KANDRA STREET TOWARDS TAXI RANK OFFLOADING, LOADING PASSENGERS AND RETURN
12.20	2202EN2202EN0	0053925 - MQEDANDABA TO ESTCOURT	
	STORE, SAVEM	ORE, CLINIC, BATA SHOE COMPANY, KW SION, MORLEGH JOIN BROOMCLIFF ROA	SSENGERS THERE, JOIN P10, PASS DLANGALALA STORE, MDUNTSHINI, MJWAYELI, BHENGU /AMDAKANE, LOSKOP POLICE STATION, LINDOKUHLE STORE, JAFTER STORE, ROSEDALE, ND TO ALEXANDRA STREET TOWARDS TAXI RANK, OFFLOADING, LOADING AND RETURN
	RETURN.		
			RA STREET, JOIN BROOMCLIFFE ROAD, TURN RIGHT P10, NO PICKING PASSENGERS AT AT ROSEDALE, JAPHTAR STORE, TURN RIGHT TO MQEDANDABA.
12.21		0053926 - TATANE TO ESTCOURT	
	PASS LINDOKU		G PASSENGERS AT AMANGWE TAXI RANK, PASS BATA SHOE COMPANY, ALONG THE WAY, , NO LOADING PASSENGERS AT DRYCOTT, TENSION, MORLEGH, JOIN BROOMCLIFF ROAD TO NG, LOADING PASSENGERS.
	RETURN.		
		TENSION, DRYCOTT, PICK UP PASSENGI	RA STREET, JOIN BROOMCLIFFE ROAD, TURN RIGHT JOIN P10, NO PICKING UP PASSENGERS ERS AT ROSEDALE, JAPTHAR STORE, BATA SHOE COMPANY, STRAIGHT TO AMANGWE TRIBAL
12.22		0053927 - LOSKOP TO ESTCOURT	
	LOADING, BATA	SHOE CO. KWAMDAKANE, LOSKOP POL	0214 MJWAYELI PRIMARY SCHOOL BHENGU STORE. SAVE MOR STORE, CLINIC JOIN P10 LICE STATION, LINDOKUHLE DRYCOTT STORE OFF – LOADING TENISIN MOONILIEGH TURN URN RIGHT JOIN ALEXANDRA STREET TURN RIGHT COME TO ESTCOURT.
40.07			REET AND TURN RIGHT TO LOSKOP ROAD P10 TO AMANGWE TAXI RANK AND RETURN.
12.23	FROM AMANGW		LIMANGAMEHLO, EMADOLOBHENI, MFOLOMA, NYAMAMBI, MANDABENI, NGODINI OFF STCOURT TAXI RANK VIA BROOMCLIFF ROAD TO ALEXANDRA STREET INTO TAXI RANK.
L			LOTOGOTT TAXTINING VIA DIDOUNICHT HUND TO ALLANINDRA STREET INTO TAXTINING.

		transport		GAZETTE
2		Department:		LGKZNG34-2023-NOV
		Transport		REGION: ALL
	ANSANA SALAR	Province of KwaZulu-Natal		HEGION. ALL
1)		nber: APP0166053	2)	Gazette Number: LGKZNG34-2023-NOV
1	Applicant: MM M ID NO. 51031152 Association: MI		4)	Applicant Address: PO BOX 230 MERRIVALE 3291
	Existing Licence ID NO. NOT APP	e Holder: NOT APPLICABLE PLICABLE	6)	Existing Licence Holder Address: NOT APPLICABLE
7)	Type of applicat	tion: NEW OPERATING LICENCE	8)	Operating Licence Number: NOTAVAILABLE
	Vehicle Type: M		10)	1 X 15 (SEATED) + 0 (STANDING)
<u> </u>	Region: UMGUN			
12.1	22068322068T10	0051237 - MPOPHOMENI TO PIETERMARITZBURG		
		MENI TAXI RANK PROCEED INTO MANDELA HIGHWAY, T (N3) FREEWAY (EAST BOUND) AND THEN OPERATE AS F		INTO (R617) BOSTON ROAD AND THEN PROCEED TILL TURN (2) TO MASUKWANE TAXI RANK IN PIETERMARITZBURG.
	TILL HOWICK AN			FT TO JOIN (N3) FREEWAY (WEST BOUND) AND THEN PROCEED 617) BOSTON ROAD AND THEN OPERATE AS PER FORWARD
	BOSHOFF STRE	D FROM PICKING UP ON FORWARD ROUTE BETWEEN C ET, ONLY PICK UP MPOPHOMENI AND INTENDED PASSE ASSENGERS TO BE DROPPED OFF ALONG THE ROUTE,	ENGERS ONI	ROAD AND CHURCH STREET, BUT AT SELGRO CENTRE ALONG Y AND CONVEY THEM TO MASUKWANE TAXI RANK FREE OF IE TAXI STOPS DESIGNATED BY THE MUNICIPALITY.
12.2	22068A22068300	0051236 - HOWICK TO MPOPHOMENI		
	PASS THE FOLL ROAD, TURN RIG STORES, TUMBI CHRIS HANI HIG PASS MPOPHON	OWING LOCATIONS SARMCOL, MIDLANDS HOSPITAL (E GHT AT TRAFFIC LIGHTS AT MERRIVALE SHELL SERVICE LE ROAD, EMAKANINI, N.P.B. AND THEN TURN RIGHT INT HWAY THEN TURN LEFT INTO MHLONGO ROAD AT ST. A	ENKAMBINI), E STATION, 1 FO MANDELA ANNE TRANS L PASS TRAN	ARD STREET, TURN RIGHT INTO R103 MAIN STREET AND THEN GREENFIELD, ESOKENI AND THEN PROCEED INTO ZEEDERBERG URN RIGHT INTO R617 BOSTON ROAD AND THEN PASS SATAN I HIGHWAY, TURN RIGHT INTO TAMBO ROAD, TURN LEFT INTO ITS TAXI RANK, TURN RIGHT INTO MANDELA HIGHWAY THEN ISITS TAXI RANK AT ANGLICAN CHURCH THEN PROCEED TO
	RANK AND EMH THEN TURN LEF STREET AND TH LEFT INTO GREE INTO MARE STR	LANGENI THEN TURN RIGHT INTO (R617) BOSTON ROAD TT INTO MORLING STREET, TURN RIGHT INTO SOMME S IEN TURN LEFT INTO MAIN STREET PASS HALFWAY TOY ENDALE SHOPPING CENTRE AND THEN RETURN ALONG) AND THEN TREET TAXI (OTA, MINI M MAIN STRE	ERATE ALONG MANDELA HIGHWAY TILL PASS MPOPHOMENI TAXI FOLLOW FORWARD ROUTE TILL CROSS UMNGENI BRIDGE AND RANK THEN PROCEED STRAIGHT CROSS HARVARD STREET, BELL JARKET, ROMAN CATHOLIC CHURCH, SUNFIELD AND THEN TURN ET TILL TURN LEFT INTO GUSH AVE AT MINI MARKET, TURN RIGHT D MAIN STREET AND TURN RIGHT INTO MORLING STREET AND
12.3	22068A22068G0	0051239 - HOWICK TO MOUNT WEST.		
	FROM BELL STF SERVICE STATIO		AND THEN C	PERATE AS PER FORWARD ROUTE BACK TO MOUNT WEST BP
	ARLINGTON SAU LODGE, MULBEI (R103) MAIN STR	WMILL, AND THEN PROCEED INTO (P165) CURRY POST F RRY HILL GUEST HOUSE, FAIR FIELD TURN OFF, OLD HA	ROAD PASS	5) AND THEN PASS THE FOLLOWING LOCATIONS: GREEN FARM, BALGOWAN TURN OFF CURRY'S POST STORE, CURRY'S POST 'EL, GROUNDCOVER, D369, D287 AND THEN TURN LEFT INTO LEFT INTO BELL STREET LEADING TO BELL STREET TAXI RANK
	OFF ALONG THE	ROUTE ONLY AT TAXI STOPS DESIGNATED BY THE MU		ETURN JOURNEY, BUT PASSENGERS TO BE PICKED UP DROPPED
12.4	22068A22068T10	0051238 - HOWICK TO HILTON COLLEGE		
	ROUTE (2) TILL	STREET TAXI RANK IN HOWICK TURN RIGHT INTO HARVA CEDARA INTERCHANGE AND TURN INTO (R103) OLD HO' ROCEED TILL HILTON COLLEGE MAIN ENTRANCE.	ARD STREET WICK ROAD	, TURN RIGHT INTO (R103) MAIN STREET AND THEN OPERATE AS AND TURN LEFT INTO (M80) HILTON AVENUE PASS HILTON
	LEFT TO JOIN (N ZEERDERBERG	3) FREEWAY (WEST BOUND) AND THE PROCEED TILL H	IOWICK AND TILL CROSS	E TILL TURN RIGHT INTO (R103) OLD HOWICK ROAD AND TURN UNDERBERG OFF RAMP AT THE STOP SIGN TURN RIGHT INTO UMNGENI BRIDGE AND TURN LEFT INTO MORLING STREET, TURN TE OF (1.1) TO THE AFFECTED AREAS
12.5	22068A22068A00	0051242 - HOWICK TO DARGLE OLD POLICE STATION:		
	FROM SOMME S PER FORWARD	STREET TAXI RANK PROCEED STRAIGHT CROSS BELL S ROUTE BACK TO DARGLE OLD POLICE STATION (KAMU)	TREET AND).	TURN LEFT INTO (R103) MAIN STREET AND THEN OPERATE AS
	ENTRANCE TO (AND THEN TURI AND TURN LEFT	(D666), FINCHLY NURSEY, SALGADES FARM, (D17), DARC N RIGHT INTO (R103) PASS LIONS RIVER CATTLE SALE Y	GLÉ SUPPLY ARD, THOKA LET LINK, LE	AGLE ROAD AND THEN PASS THE FOLLOWING LOCATIONS: STORE, LIONS RIVER POLO GROUND, HEBRON HAVEN TURN OFF INS STORE, LIONS RIVER CEMENTERY, MANDELA MANUMENT MAC TIMBERS, SUNFIELD, ROMAN CATHOLIC CHURCH, MINI OCEED TO SOMME TAXI RANK.

		transport		GAZETTE
2		Department: Transport		LGKZNG34-2023-NOV
	AND AND A SAME	Province of KwaZulu-Natal		REGION: ALL
1)	Application Nun	nber: APP0166119	2)	Gazette Number: LGKZNG34-2023-NOV
3)	Applicant: BW S ID NO. 56122857 Association: Hit		4)	Applicant Address: 20 DICKS AVENUE SEAVIEW, DURBAN
5)	Existing Licence ID NO. NOT APP	e Holder: NOT APPLICABLE PLICABLE	6)	4094 Existing Licence Holder Address: NOT APPLICABLE
7)	Type of applicat	tion: NEW OPERATING LICENCE	8)	Operating Licence Number: NOTAVAILABLE
9)	Vehicle Type: M	IINIBUS	10)	1 X 15 (SEATED) + 0 (STANDING)
11)	Region: HARRY	GWALA		
12.1	FROM HIGHFLA) SOUTHERN FREEWAY, TURN LEFT INTO MOORE ROAD AN	.RK RYN ID PROC	IE, LEFT INTO N2 AND PROCEED TO DURBAN, ENTERING DURBAN EED TO RANK 100A IN SYDNEY ROAD AND RETURN TO HIGHFLATS
	FROM SYDNEY	ROAD TAXI RANK, RIGHT INTO CANBERRA ROAD OR MC DO TE DIRECTION TO HIGHFLATS TAXI RANK.	NALD R	OAD, RIGHT INTO GALE STREET AND PROCEED AS PER ROUTE 1
				RE ROAD, RIGHT INTO WARWICK AVENUE, LEFT INTO ETNA LANE THE SAME ROUTES TO HIGHFLATS.
12.2				IG PIETERMARITZBURG ALONG RICHMOND ROAD, ALEXANDRA
12.3	2100HE2100HE0 EXCLUDE BUS S	0048954 - PASSENGERS MAY BE PICKED UP AND / OR SET I STOPS.	DOWN C	NLY AT DESIGNATED TAXI RANKS OR TAXI STOPS, WHICH
	ON INBOUND TF LANE.	RIP TO DURBAN, NO PASSENGERS MAYBE PICKED UP EN R	OUTE FF	30M ENTERING N2, UNTIL REACHING 100A IN SYDNEY ROAD/ETNA
	ON THE RETUR	N TRIP TO HIGHFLATS, NO PASSENGERS MAY BE SET DOW	N UNTIL	REACHING R612.
	ENTRY OR RAN		THE WE	RITTEN PERMISSION OF THE LANDLORD, A COPY OF WHICH MUST
	WITHOUT HAVIN 22 OF 2000, THE SUPPLIED TO TH	PICKING UP OR SETTING DOWN OF PASSENGERS ON SUC	RS ON A CH ROUT	COMMON ROUTE AS CONTEMPLATED BY SECTION 88(2)(B)OF ACT TE IS NOT PERMITTED. A COPY OF SUCH AGREEMENT MUST BE
		ISSUED BY THE RESPECTIVE MUNICIPALITIES MUST BE OB SUCH AS DURBAN AND PIETERMARITZBURG.	TAINED	AND PRODUCED IN RESPECT OF ALL LONG DISTANCE
		THER ON STREET OR OFF STREET, ONLY TAXI THAT CAN E LES MUST HOLD ELSEWHERE.	BE ACCC	MODATED IN THE DERMACATED AREA MAY OCCUPY THE RANK.
12.4	2100HE22066O1	0048951 - HIGHFLATS TO UMZINTO		
		TS TAXI RANK, TURNS LEFT INTO R612 AND PROCEED TO U	MZINTO	TAXI RANK AND RETURN ALONG THE SAME ROUTE.
12.5		0048952 - HIGHFLATS TO HLOKOZI TS TAXI RANK INTO R612, TURN INTO AND ALONG P73 TO H	LOKOZI	TAXI RANK AND RETURN ALONG THE SAME ROUTE.
12.6	2100HE22066V1	0048953 - HIGHFLATS TO ST FAITHS.		
	FROM HIGHFLA	TS TAXI RANK TO ST FAITHS TAXI RANK ALONG P68 AND RE	TURN.	
12.7	FROM HIGHFLA	0048950 - HIGHFLATS TO IXOPO TS TAXI RANK INTO ALONG R612 TO IXOPO, LEFT INTO MAIN I RANK ALONG THE SAME ROUTE.	N STREE	T TO THE IXOPO TAXI RANK IN MAIN STREET AND RETURN TO

	Dej Tra	ansport partment: nsport vince of KwaZulu-Natal		GAZETTE LGKZNG34-2023-NOV REGION: ALL
1)	Application Number:	APP0166147	2)	Gazette Number: LGKZNG34-2023-NOV
3)	Applicant: SK NENE ID NO. 870515537008 Association: GREYTO	9 DWN TAXI ASSOCIATION	4)	Applicant Address: P O BOX 1516 GREYTOWN 3250
5)	Existing Licence Hole ID NO. NOT APPLICA	ler: NOT APPLICABLE BLE	6)	Existing Licence Holder Address: NOT APPLICABLE
7)	Type of application:	NEW OPERATING LICENCE	8)	Operating Licence Number: NOTAVAILABLE
9)	Vehicle Type: MINIBU	IS	10)	1 X 15 (SEATED) + 0 (STANDING)
11)	Region: UMGUNGUN	DLOVU		
12.1	2202C72202C70005453	33 - GREYTOWN TO MHLANGANI		
				NG TO R74, CONTINUE, PASS MUDEN, OFFLOADING AND RETURN TO GREYTOWN WITH SAME ROUTE TO SARGEANT

		transport		GAZETTE
2		Department:		
2		Transport		LGKZNG34-2023-NOV
	AND	Province of KwaZulu-Natal		REGION: ALL
1)	Application Nur	nber: APP0166163	2)	Gazette Number: LGKZNG34-2023-NOV
3)	Applicant: M NE ID NO. 86020362 Association: IM		4)	Applicant Address: 40406 NOVUKA LOCATION IMPENDLE 3227
5)	Existing Licence ID NO. NOT APP	e Holder: NOT APPLICABLE PLICABLE	6)	Existing Licence Holder Address: NOT APPLICABLE
7)	Type of applicat	tion: NEW OPERATING LICENCE	8)	Operating Licence Number: LGKZN0403002425
9)	Vehicle Type: M	IINIBUS TAXI	10)	1 X 9-16 (SEATED) + 0 (STANDING)
11)	Region: UMGUN	NGUNDLOVU		
12.1	22068T22068T00	0051028 - IMPENDLE TO BULWER (VIA NEW FOUR CENT).		
	(R617) BULWER LEADING TO KW	ROAD AT NEW FOUR CENT, PASS NCWADI TURN OFF, KWA	-MBOKC	INTO (P130), THEN OPERATE AS PER ROUTE (1), TURN RIGHT INTO DOO, KWA-HLANGANANI, TURN LEFT INTO UNNAMED ROAD, LONG THE SAME ROUTE, TURN LEFT TO REJOIN (R617) BULWER
	RETURN.			
	FROM BULWER AND IMPENDLE		HEN OP	ERATE AS PER FORWARD ROUTE, BACK TO IMPENDLE DISTRICTS
	RETURN ROUTE		O IMPEN	OFF AND BULWER TAXI RANK, ON FORWARD ROUTE, BUT ON THE IDLE TAXI RANK AND IMPENDLE DISTRICTS. BUT PASSENGERS TO THE MUNICIPALITY.
12.2	22068T22068T00	0051052 - CHARTER SERVICE		
	FROM IMPENDL	E TAXI RANK TO POINT WITHIN PROVINCE OF KZN ONLY. NO		IG UP OR SETTING DOWN OF PASSENGERS EN ROUTES.
12.3	22068T22068T00	0051027 - IMPENDLE AND DISTRICT TO BULWER (VIA SOLOK	OHLO)	
	FROM IMPENDLE TAXI RANK, TURN RIGHT INTO MAFAHLENI STREET, TURN RIGHT INTO (P130), TURN RIGHT INTO (P127), PROCEED, THEN OPERATE AS PER ROUTE (29), CROSS INZINGA BRIDGE, TURN LEFT AND PROCEED ALONG (P127), TILL PASS UMKHOMAZI LOCATION, CROSS UMKHOMAZI BRIDGE, TURN LEFT INTO (P128), LEADING TO INGWE MUNICIPALITY (BULWER), PICK UP AT LOWER MAKHUZENI, THEN RETURN ALONG THE SAME ROAD TILL TURN LEFT INTO (P127), PROCEED TO PICK UP AT HALFDEAL, UPPER – MAKHUZENI, BROTHENI, TURN LEFT INTO (P247) CROSS UMKHOMAZANE RIVER, PASS D1356, THEN TURN RIGHT TO REJOIN (P128), PROCEED TO PICK UP AT SOLOKOHLO LOCATION, ALONG THE ROUTE, TURN LEFT INTO (R617) BULWER ROAD AND PROCEED, TURN RIGHT INTO UNNAMED ROAD LEADING TO KWAHLANGANANI CLINIC, DROP OFF PASSENGERS ONLY, RETURN ALONG THE SAME ROAD, TURN LEFT INTO (R617) BULWER ROAD, PROCEED, TURN LEFT INTO BULWER TAXI RANK.			
	RANK. (RESTRIC	TAXI RANK, TURN RIGHT INTO (R617) BULWER ROAD, OPER CTED FROM PICKING UP BETWEEN (P128) AND (R617) BULW		PER FORWARD BACK TO IMPENDLE DISTRICT AND IMPENDLE TAXI D).
12.4	22068T22068T00	0051038 - STOFFELTON TO IMPENDLE.		
	TURN LEFT INTO STRAIGHT TO H TURN LEFT INTO BRIDGE THEN C STREET, TURN	D 9D3630, LEADING TO MHOTLOUNG, PICK UP AND DROP OI IALFDEAL, D (P127), PROCEED TILL COSS UMKHOMAZI BRIDGE, PASS (FF PASS JMKHON ROUTE	OLLOWING LOCATIONS: CLARENCE, SIMINZA TRIBAL COURT THEN ENGERS, RETURN ALONG THE SAME ROUTE AND PROCEED MAZI LOCATION, NTHEBANE, TURN RIGHT AND CROSS INZINGA FROM IMPENDLE TAXI RANK, TURN RIGHT INTO MAFAHLENI ER FORWARD ROUTE BACK TO STOFFELTON

		transport Department:	GAZETTE LGKZNG34-2023-NOV
	Internet State	Transport Province of KwaZulu-Natal	REGION: ALL
12.5	22068T2100H300	0051024 - 1. INGUGA TO PIETERMARITZBURG	
	FORWARD ROU	ITE.	
	PRIMARY SCHO PASS EQUTSHIN EQUTSHINI BRIE	GO, INGUGA LOCATION, OPERATE ALONG (A1884) UP TO KWAXABA STORE FROM TH JOL, OKHALWENI THEN PROCEED TO EBHALEKISI FROM OKHALWENI TURN RIGHT IN NI LOCATION CROSS KWA-NGIVI RIVER AND THEN PASS KWA-K.ZULU THEN TURN LI DGE THEN PROCEED INTO INTERSECTION OF (D1226) AND (D1227) AT EBHALEKISI A FT INTO (D1228) LEADING TO NTSHIYABANTU AND SENZO STORE TO PICK UP AND S	NTO (A1881) CROSS EQUTSHINI RIVER AND THEN EFT INTO (D1226) THEN PROCEED TILL CROSS AND THEN PROCEED PASS KWAMHLAKUVANA
	RETURN.		
	LEADING TO SH. PROCEED UNTIL LOCATIONS: EP. BRIDGE, ENTOK	ME ROAD TILL THE ITERSECTION OF (D1228) AND (D1226) THEN TURN LEFT TO REJO HALLFISH TO PICK UP AND SETTING DOWN AND THEN RETURN ALONG THE SAME RO IL TURN LEFT INTO (P127) AT THE INTERSECTION OF (D1226) AND (P127) THEN PROC YA'IPINI AND (D1234), EMBALIYEZWE STORE, KWA-BHENCE, KWAQWEBEDE, BRINGTO (OZWENI, WILLOW AND THEN TURN LEFT INTO (P130) AND TURN LEFT INTO MAFAHI UP AND SETTING DOWN.	OAD TILL TURN LEFT TO REJOIN (D1226) THEN EED TILL PASS THE FOLLOWING DISTRICTS OR DN, STHUNJWANA, MQABULAGUDU, KWA-KHETHA
	ALTERNATIVE.		
	AND (P127), THE ROAD, TURN LE GEBHASI STORE FOLLOWING LOO EDENDALE ROA HAVELOCK TAXI TAXI RANK TOD DROP OFF PASS	LE TAXI RANK, TURN RIGHT INTO MAFAHLENI STREET, THEN TURN RIGHT INTO (P13) EN PROCEED STRAIGHT INTO (P127), PASS KWA-GOMANE, (D14), PROCEED TILL THI EFT INTO (R617) BULWER ROAD, THEN PROCEED PASS THE FOLLOWING LOCATIONS E, BOSTON FARMERS EXCHANGE AND BOSTON POLICE STATION, TURN RIGHT INTO (CATIONS: KWASANTI CLINIC, ELANDSKOP, TAYLORS HALL, KWA-GEZUBUSO, KWA-V AD, DAMBUZA, EDENDALE HOSPITAL, PLESSISLAER AND PLESSISLAER INDUSTRIAL, (I RANK TO DROP OFF AND THEN PROCEED INTO PINE STREET, TURN LEFT INTO HA DROP OFF AND THEN RIGHT INTO HAVELOCK STREET, TURN RIGHT INTO PINE SENGERS ALONG THE ROUTE, TURN RIGHT INTO CHAPEL STREET, LEFT INTO (M70) IEF STREET, TURN LEFT INTO PIETERMARITZ STREET, PROCEED INTO HAVELOCK S	E INTERSECTION OF (P127) AND (R617) BULWER S: BOSTON CALTEX SERVICE STATION, KWA- O (P7), ELANDSKOP, ELANDSKOP ROAD, PASS THE /ULISAKA, HENLY DAM, PROCEEED INTO (M70), MASONS MILL, CAMPS DRIFT, TURN INTO VELOCK STREET, TURN LEFT INTO HAVELOCK E STREET, TURN LEFT INTO CHURCH STREET, TO LONGMARKET STREET, PROCEED TILL TURN
	RETURN ROUTE	Ξ.	
		CK TAXI RANK, PICK UP , TURN LEFT INTO HAVELOCK STREET, TURN LEFT INTO BAV RIGHT INTO (M70), EDENDALE ROAD, THEN OPERATE AS PER FORWARD ROUTE AL	
12.6	22068T22068T00	0051036 - 13. GOMANE TO IMPENDLE.	
	FORWARD ROU	ITE.	
	PROCEED TILL 1	MKHOSI – GOMANE OPERATE ALONG (1351), TILL PROCEED INTO (A1852), THEN CRO TURN RIGHT INTO (P127), PROCEED STRAIGHT INTO (P130), TURN LEFT INTO MAFAI UP AND DROP OFF.	
	RETURN ROUTE	Ξ	
		LE TAXI RANK, URN RIGHT INTO MAFAHLENI STREET, PROCEED STRAIGHT AND CRC ITE BACK TO NHLABAMKHOSI – GOMANE .	DSS (P130) INTO (D1351) THEN OPERATE AS PER
12.7		ON ON FORWARD ROUTE). 0051025 - GOMANE TO PIETERMARITZBURG	
12.7	FORWARD ROU		
	FROM NHLABAN PROCEED TILL 1 TAXI RANK TO P	MKHOSI – GOMANE OPERATE ALONG (D1351), TILL PROCEED INTO (A1852), THEN CF TURN RIGHT INTO (P127), THEN PROCEED STRAIGHT INTO (P130), TURN LEFT INTO PICK UP AND DROP OFF, TURN RIGHT INTO MAFAHLENI STREET, TURN RIGHT INTO E (1) ALL THE WAY TO PIETERMARITZBURG.	MAFAHLENI STREET, TURN LEFT INTO IMPENDLE
	RETURN ROUTE	<u>E.</u>	
		CK TAXI RANK OPERATE AS PER ROUTE (1) ALL THE WAY BACK TO IMPENDLE TAXI I JTE ALL THE WAY BACK TO NHLABAMKHOSI – GOMANE	RANK AND FROM IMPENDLE TAXI RANK FOLLOW
12.8	22068T21004R10	0051026 - INGUGA TO DURBAN.	
	FROM (M70) EDB INTO MARKET R CAMPERDOWN, KLOOF, DROP O CROMPTON STF PAVILLION, SHE ROAD, OFFLOAD	30, INGUGA LOCATION OPERATE AS PER ROUTE (1) ALL THE WAY TO PIETERMARIT. ENDALE ROAD, THE PROCEED INTO RING ROAD, PROCEED TO MURRAY ROAD, TUP ROAD, PROCEED INTO (N3) FREEWAY (EAST BOUND) AND PASS THE FOLLOWING LO , CATO-RIDGE, PEACE VALLEY, TURN LEFT INTO (M13) FREEWAY, PROCEED TILL PA DFF PASSENGERS ONLY, TURN LEFT INTO (M31) OLD MAIN ROAD IN PINETOWN, DR REET, TURN LEFT TO REJOIN (M13) FREEWAY TOWARDS EAST THEN PROCEED LEF ERWOOD, TURN LEFT INTO (M13) BEREA ROAD NORTH TO OFF-LOAD ONLY ALONG T D PASSENGERS AT ENGEN SERVICE STATION, TURN RIGHT INTO MARKET ROAD, TU TURN LEFT INTO (MOORE ROAD, TURN LEFT INTO RANK (59B), IN DURBAN.	IN LEFT INTO CB DOWNES ROAD, TURN RIGHT DCATIONS: ASHBURTON, UMLAAS ROAD, ISS POLO PONY, HILLCREST TURN OFF, GILLITS, DP OFF PASSENGERS ONLY, TURN RIGHT INTO T INTO (N3) DURBAN, PROCEED, PASS WESTVILLE, THE ROUTE, PROCEED INTO (M13), OLD DUTCH
	RETURN.		
	AND PROCEED I	9B) IN DURBAN, TURN LEFT INTO MOORE ROAD, TURN RIGHT INTO WILLIAMS ROAD, INTO WARWICK AVENUE, PASS MARKET AND TURN LEFT INTO CANNONGATE ROAD HILL TOLL PLAZA, FOLLOW FORWARD ROUTE ALL THE WAY BACK TO IMPENDLE TA), PROCEED INTO (N3) FREEWAY (WEST BOUND),

		transport	GAZETTE
- Sh		Department:	LGKZNG34-2023-NOV
		Transport Province of KwaZulu-Natal	REGION: ALL
12.9		0051029 - IMPENDLE AND DISTRICTS TO UND	DERBERG
	FORWARD ROU		
	ROUTE (29), TIL MKHOMAZANA,	L CROSS INZINGA BRIDGE, TURN RIGHT ANI TURN RIGHT INTO (P252), TURN LEFT INTO (II STREET, TURN RIGHT INTO (R130), TURN RIGHT INTO (P127), THE OPERATE AS PER D OPERATE AS PER ROUTE (31) TILL PASS (P247), BROTENI STORE, BUSHSIDE, NGQIYA, (P27), THEN PROCEED INTO (P126) SANI ROAD, PASS HIMEVILLE, TURN LEFT INTO (R617) IAIN ROAD, TURN RIGHT INTO OLD MAIN ROAD TAXI RANK IN UNDERBERG.
	ALTERNATIVE F	ROUTE.	
) (D1225), LEADING TO (IMBALIYEZWEIN), TURN LEFT INTO (D1234), LEADING TO SWAMP, TURN LEFT TO REJOIN (P127), THEN OPERATE AS PER ROUTE (33) ALL THE WAY TO
	RETURN ROUTI FROM UNDERB P126 SANI ROA	ERG TAXI RANK SITUATED IN OLD MAIN ROA	AD, TURN LEFT INTO OLD MAIN ROAD, PROCEED STRAIGHT INTO (R617), TURN RIGHT INT THE WAY BACK TO IMPENDLE DISTRICTS AND IMPENDLE TAXI RANK.
12.10	22068T22068T0	0051030 - INGUGA TO IMPENDLE	
	PRIMARY SCHC QUTSHINI LOCA BRIDGE, PROCI D1228, LEADING LEFT TO REJOII LEFT TO REJOII THE FOLLOWIN S'THUNJWANA,	DOL, OKHALWENI, PROCEED TO EBHALEKISI ATION, CROSS KWA-NGCIVI RIVER, PASS KW EED INTO INTERSECTION OF (D1226 AND D1 3 TO NTSHIYABANTU (SENZO STORE), THEN N D1226, PROCEED INTO A1880, LEADING TC N (D1226), THEN PROCEED, TURN LEFT INTO G DISTRICTS OR LOCATIONS: EPAYIPINI AND	1884) UP TO KWA XABA STORE, FROM THERE PROCEED INTO (D1227), PASS INGUGA OR FROM OKHALWENI TURN RIGHT INTO (A1881), CROSS QUTSHINI RIVER, PASS (A K. ZUMA, THEN TURN LEFT INTO (D1226), THEN PROCEED TILL CROSS QUTSHINI 227) AT EBHALEKISI (KWA-MHLAKUVANA), THEN CROSS THE RIVER, TURN LEFT INTO RETURN ALOOMG THE SAME ROAD TILL THE INTERSECTION OF (D1228) AND D1226, TUP 0 SHALLFISH TO PICK UP AND DROP OFF, THEN RETURN ALONG THE SAME ROAD, TURN 0 (P127), AT THE INTERSECTION OF (D1226), AND (P127), THEN PROCEED TILL PASSING D D1234, EMBALIYEZWE STORE, KWA – BHENC-BHENCE, KWA-QWBEDE, BRINGTON, TOKOZWENI, WILLOW, TURN LEFT INTO (P130), TURN LEFT INTO MAFAHLENI STREET,
	FROM IMPENDL	E TAXI RANK, TURN RIGHT INTO MAFAHLEN	I STREET, TURN RIGHT INTO (P130), TURN RIGHT INTO (P127), THEN OPERATE AS PER AS PER FORWARD ROUTE BACK TO INGUGA LOCATION
12.11		0051032 - SWAMP TO IMPENDLE	
	RIGHT INTO (P1	OPERATE ALONG (A1869), TURN LEFT INTO (27), OR TURN RIGHT INTO (D1225), LEADING O IMPENDLE TAXI RANK	D1234), THEN PROCEED STRAIGHT ALONG THIS ROAD, TURN RIGHT INTO (P127), OR TUP TO (EMBALIYEZWE – IN), TURN RIGHT INTO (P127), THEN OPERATE AS PER ROUTE (34)
		LE TAXI RANK, TURN RIGHT INTO MAFAHLEN JTE BACK TO SWAMP	I STREET, TURN RIGHT INTO (P130), TURN RIGHT INTO (P127), THEN OPERATE AS PER
12.12		0051033 - EKUKHANYENI TO IMPENDLE	
	FROM EKUKHA	NYENI MISSION, OPERATE ALONG (D1221), T	URN RIGHT (P127), THEN OPERATE AS PER ROUTE (34) TO IMPENDLE TAXI RANK
		LE TAXI RANK, TURN RIGHT INTO MAFAHLEN JTE BACK TO EKUKHANYENI	I STREET, TURN RIGHT INTO (P130), TURN RIGHT INTO (P127), THEN OPERATE AS PER
12.13		0051034 - COME & SEE TO IMPENDLE	
	FROM COME &	SEE LOCATION, OPERATE ALONG (D1350), T	URN RIGHT INTO (P127), THEN OPERATE AS PER ROUTE (34) TO IMPENDLE TAXI RANK.
	RETURN ROUTI	Ē	
	FORWARD ROL	JTE BACK TO COME AND SEE. (NO RESTRICT	I STREET, TURN RIGHT INTO (P130), TURN RIGHT INTO (P127), THEN OPERATE AS PER FION ON FORWARD AND RETURN ROUTE).
12.14		0051035 - SMILO-BAR TO IMPENDLE	
	FORWARD ROU		
	INTERSECTION	OF (D14) AND (A1886), TURN RIGHT INTO (D	ITO (A1886), LEADING TO KWA-PHINDANGENE, RETURN ALONG THE SAME ROAD TILL THI 14), LEADING TO S'THUNJWANA, TURN RIGHT INTO (P127), OR AT THE INTERSECTION OF IFTER KWA-KHETHA BRIDGE, OPERATE AS PER ROUTE (34) TO IMPENDLE TAXI RANK.
	RETURN ROUT	E	
		E TAXI RANK, TURN RIGHT INTO MAFAHLEN ITE BACK TO SMILO – BAR (NO RESTRICTION	II STREET, TURN RIGHT INTO (P130), TURN RIGHT INTO (P127), THEN OPERATE AS PER N ON FORWARD AND RETURN ROUTE)
12.15	22068T22068T0	0051037 - NOVUKA TO IMPENDLE	
		LOCATION OPERATE ALONG (P131), TURN F I RANK TO PICK UP AND DROP OFF PASSENG	RIGHT INTO (P130), PROCEED TILL TURN RIGHT INTO MAFAHLENI STREET, TURN LEFT IN GERS
	FROM IMPENDL		STREET, TURN LEFT INTO (P130), THEN OPERATE AS PER FORWARD ROUTE BACK TO
12.16	22068T22068T0	0051031 - INZINGA TO IMPENDLE	
	TURN RIGHT IN PROCEED STRA THE FOLLOWIN STRAIGHT ALO	TO (P129), AT THE INTERSECTION OF (A1891 AIGHT INTO (A1887), LEADING TO PANINKUKI IG LOCATIONS: EMAROMENI, NXAMALALA TR	HEN TURN LEFT INTO (A1897), TURN RIGHT INTO (P129) AT THE INTERSECTION OF (A1897) I) AND (P129), THEN PROCEED, TURN LEFT INTO (A1890), LEADING THE ESKHALENI, HU AND KWA-NZAMA STORE, PROCEED TILL TURN RIGHT TO REJOIN (P129), THEN PASS RIBAL COURT, NXAMALALA CLINIC AND LAGAJU SECONDARY SCHOOL, THE PROCEED 9) AND (P127), PRIOR TO CROSS INZINGA BRIDGE, THEN PROCEED STRAIGHT INTO (P127 (I RANK
		E TAXI RANK, TURN RIGHT INTO MAFAHLEN ITE BACK TO IZINGA LOCATION.	I STREET, TURN RIGHT INTO (P130), TURN RIGHT INTO (P127), THEN OPERATE AS PER

		transport		GAZETTE
2		Department: Transport		LGKZNG34-2023-NOV
~	ALL	Province of KwaZulu-Natal		REGION: ALL
1)	Application Num	nber: APP0165501	2)	Gazette Number: LGKZNG34-2023-NOV
3)	Applicant: A SJI ID NO. 57043002 Association: NE		4)	Applicant Address: A 317 THEMBA PLACE KWADABEKA TOWNSHIP 3610
5)	Existing Licence ID NO. 55041654	e Holder: TJ SJENDU 417086	6)	Existing Licence Holder Address: A317 KWADABEKA T/SHIP CLERMONT, PINETOWN KWAZULU NATAL KWA-ZULU NATAL 3620
7)	Type of applicat	tion: DECEASED TRANSFER AND NEW OPERATING	8)	Operating Licence Number: LKNKZN0123406
9) 11)	Vehicle Type: M Region: GREAT		10)	1 X 9-16 (SEATED) + 0 (STANDING)
12.1	2206LA21004R00 FROM NEWLANI WEST DRIVE RIG INTO ALPINE RC AND PROCEED FIELD STREET A (RESTRICTED F RETURN LEG BE II. RIGHT INTO T UMGENI ROAD, PROCEED ALON NO.69 ON ALICE	0049135 - NEWLANDS WEST TO DURBAN DS WEST/WESTRIDGE(NEWLANDS WEST)TO DURBAN TO AL GHT INTO INANDA ROAD (M21)AND ALONG ANY OF THE FOL JAD INTO BRICKFIELD ROAD LEFT INTO RAMSAY AVENUE, IN TO RANK NO.69 ON ALICE STREET OR ALONG ALICE STREE AND PROCEED TO THE TAXI STOP ON FIELD STREET. ROM PICKING UP ON FORWARD LEG BETWEEN ALPINE ROA ETWEEN ALPINE AND BRICKFIELD ROAD). "HE N2 LEFT INTO UMGENI ROAD (M19) OR ALONG INANDA F SOLDIERS WAY, RIGHT INTO PINE STREET, RIGHT INTO FIE NG FIELD STREET, LEFT INTO QUEEN STREET, RIGHT INTO FI STREET.	Lowing NTO BEF T Right D AND F ROAD, IN LD STRE RUSSEL	OUTES WITHIN THE NEWLANDS WEST AREA INTO NEWLANDS ROUTES: I. RIGHT INTO THE N2 LEFT INTO UMGENI ROAD, RIGHT REA ROAD NORTH INTO OLD DUTCH ROAD INTO ALICE STREET INTO SOLDIERS WAY, RIGHT INTO PINE STREET, RIGHT INTO BRICKFIELD ROAD) (RE RESTRICTED FROM SETTING DOWN ON TO SEA COW ROAD, RIGHT INTO NORTH COAST ROAD, INTO ET, AND PROCEED TO THE TAXI STOP ON FIELD STREET OR STREET, RIGHT INTO ALICE STREET AND PROCEED TO RANK
	ROAD). ON THE RETURI	N TRIP TO NEWLANDS WEST, NO PASSENGERS MAY BE SET	DOWN	UNTIL REACHING NEWLANDS WEST DRIVE OR BRIARDALE DRIVE.
12.2	2206LA21004R00	0049136 - DURBAN TO NEWLANDS.		
	N2,LEFT INTO T			LD STREET, INTO CANONGATE ROAD, INTO THE N3,INTO THE S WEST DRIVE OR BRIARDALE DRIVE AND CONTINUE ALONG ANY
	ALTERNATIVE			
	N2LEFT INTO TH	I STOP ON FIELD SREET, ALONG FIELD STREET, LEFT INTO L HE M19 OFF RAMP LEFT INTO INANDA ROAD, LEFT INTO NEW NDS WEST ROUTES TO NEWLANDS/WESTRIDGE.		D STREET, INTO CANONGATE ROAD, INTO THE N3INTO THE WEST DRIVE OR BRIARDALE DRIVE AND CONTINUE ALONG ANY
	ALTERNATIVEL	Υ.		
		I STOP ON FIELD STREET, ALONG FIELD STREET LEFT INTO)FF – RAMP, LEFT INTO INANDA ROAD, LEFT INTO NEWLAND		LD STREET, INTO CANONGATE ROAD, INTO N3, INTO N2, LEFT DRIVE.
		VE AND CONTINUE ALONG ANY OF THE NEWLANDS WEST F	OUTES	TO NEWLANDS WEST /WESTRIDGE.
	ALTERNATIVEL	Y		
	UMGENI ROAD (I STOP ON FIELD STREET, ALONG FIELD STREET INTO ALBE (M19), RIGHT INTO THE N2 OFF – RAMP	RT STR	EET, INTO UMGENI ROAD INTO NORTH COAST ROAD [INTO
		DAST ROAD, RIGHT INTO SEA COW LAKE ROAD, INTO INAND	A ROAD	AND PROCEED AS IN (1.3).
12.3	FROM NEWLANI PROJECT),INTO	0049137 - NEWLANDS WEST TO DURBAN METRO DS WEST (CASTLEHILL AREAMILARINA DRIVE, VIA NEWLAN) BRIARDALE DRIVE, ALONG BRIARDALE DRIVE, RIGHT INTO H ROAD, INTO ALICE STREET AND PROCEED TO RANK NO.6	INANDA	ROAD, RIGHT INTO THE N2, INTO N3, INTO BEREA ROAD NORTH,
12.4	FROM NEWLANI	ONG INTO THE N3, ALONG THE N3 INTO BEREA NORTH, INTO		RIGHT INTO BRIARDALE DRIVE, RIGHT INTO INANDA ROAD, RIGHT JTCH ROAD, INTO ALICE STREET, AND PROCEED TO RANK NO.69

ð		transport			
4		Transport Province of KwaZulu-Natal		REGION: ALL	
1)	Application Nu	mber: APP0165940	2)	Gazette Number: LGKZNG34-2023-NOV	
3)	Applicant: TBP ID NO. 6401180 Association: ZV		4)	Applicant Address: P O BOX 47276 PIETERMARITZBURG 3200	
5)	Existing Licenc ID NO. 5705185	e Holder: NS RADEBE 214086	6)	Existing Licence Holder Address: PO BOX 47276 PIETERMARITZBURG KWA ZULU NATAL 3200	
7) 9) 11)	Type of applica Vehicle Type: M Region: UMGUI		8) 10)	Operating Licence Number: LGKZN0403000054 1 X 15 (SEATED) + 0 (STANDING)	
12.1	2202GM238N1W	/00051170 - ZWARTKOP TAXI ASSOCIATION.			
	1.1 FROM GUBE	SHE TO RETIEF STREET TERMINAL.			
		M GUBESHE TERMINUS INTO AND ALONG P399 INTO ZM (M80), INTO AND ALONG BERG STREET TO THE RANK A		R139, INTO SWEETWATERS ROAD, INTO SWARTKOP ROAD, INTO NER OF RETIEF AND BERG STREET.	
	1.2 FROM RETIE	EF STREET TERMINAL TO GUBESHE			
	LEFT INTO VICT		HT INTO MA	T STREET, LEFT INTO BOOM STREET, RIGHT INTO RETIEF STREET, YORS WALK WHICH BECOMES SWARTKOP ROAD AND INTO) GUBESHE TERMINUS.	
12.2		0051191 - HILTON COLLEGE TO PIETERMARITZBURG			
				RETURN TO N3 INTERSECTION AND RIGHT INTO N3, INTO DUNCAN NGMARKET STREET AND LEFT INTO FREEDOM SQUARE(NEW TAXI	
				NTO BOSHOFF STREET, INTO CHATTERTON ROAD, INTO THE N3, O HILTON COLLEGE; AS PER THE FORWARD ROUTE IN REVERSE;	
	FROM CITY TEF RETURN TO HIL	RMINAL (FREEDOM SQUARE), RIGHT INTO CHURCH STF. TON AND PROCEED TO HILTON COLLEGE AS PER THE I	REET, AND L FORWARD F	EFT INTO N3, INTO HILTON (QUARRY SHOPPING CENTRE), ROUTE IN REVERSE.	
12.3	22068822068T0	0051192 - ZAYEKA TO PIETERMARITZBURG			
	FROM ZAYEKA- INTO MAYORS	BHEKIZIZWE SCHOOL (D1132), INTO AND ALONG P399 IN WALK (M80), INTO AND ALONG BERG STREET TO THE R/	NTO ZM109, I ANK AT THE	INTO MR139, INTO SWEETWATERS ROAD, INTO SWARTKOP ROAD, CORNER OF RETIEF AND BERG STREET	
	VICTORIA ROAD		AYORS WAL	EFT INTO BOOM STREET, RIGHT INTO RETIEF STREET, LEFT INTO K WHICH BECOMES SWARTKOP ROAD AND INTO SWEETWATERS ZIZWE SCHOOL (D1132).	
12.4	22068T22068T0	0051193 - 4.1 FROM BHOBHONOMA (D1130) TO PIETERM	ARITZBURG	H, RETIEF STREET TERMINAL.	
		M BHOBHONOMA, INTO AND ALONG P399 INTO ZM109, IN (M80), INTO AND ALONG BERG STREET TO THE RANK A		INTO SWEETWATERS ROAD, INTO SWARTKOP ROAD, INTO NER OF RETIEF AND BERG STREET.	
	4.2 FROM RETIE	EF STREET TERMINAL TO BHOBHONOMA (D1130).			
	LEFT INTO VICT SWEETWATERS	ORIA ROAD WHICH BECOMES WINSTON ROAD AND RIG 5 ROAD (M80), INTO M139, INTO ZM109, INTO P399 AND F	HT INTO MA	IT STREET, LEFT INTO BOOM STREET, RIGHT INTO RETIEF STREET, YORS WALK WHICH BECOMES SWARTKOP ROAD AND INTO) BHOBHONOMA.	
12.5		00051194 - 5.1 FROM EZIBONIVINI TO RETIEF STREET TE			
	WALK (M80), IN	TO AND ALONG BERG STREET TO THE RANK AT THE CO		O SWEETWATERS ROAD, INTO SWARTKOP ROAD, INTO MAYORS ETIEF AND BERG STREET.	
		EF STREET TERMINAL TO EZIBONIVINI (P142).			
	LEFT INTO VICT		HT INTO MA	IT STREET, LEFT INTO BOOM STREET, RIGHT INTO RETIEF STREET, YORS WALK WHICH BECOMES SWARTKOP ROAD AND INTO) EZIBONIVINI.	
12.6	22068T22068T0	0051197 - 6.1. FROM MBUTSHANA (A3683) TO HILTON HC	TEL.		
		M MBUTSHANA, INTO P139 AND PROCED TO HILTON HO	TEL DIRECT		
		ON HOTEL TO MBUTSHANA (A3683).			
12.7		IOM HILTON HOTEL, INTO P 139 AND PROCEED TO MBU 20051200 - 7.1. FROM GUBESHE TERMINUS TO SOMME S			
		M GUBESHE TERMINUS, INTO MR139, INTO HILTON, INTO EDERBURGH ROAD WHICH BECOMES MAIN ROAD, INTO		AREL ORHTMANN ROAD, INTO DISTRICT ROAD, INTO WILSON STREET AND PROCEED TO SOMME STREET RANK.	
	7.2. FROM SOM	ME STREET RANK TO GUBESHE.			
	OUTBOUND: FROM SOMME STREET RANK, INTO MAIN ROAD WHICH BECOMES ZEEDERBURGH, INTO WILSON ROAD, DISTRICT ROAD, INTO CAREL OHRTMANN ROAD, INTO P367 INTO M139 AND PROCEED TO GUBESHE TERMINUS.				



transport

Department: Transport **Province of KwaZulu-Natal**

GAZETTE LGKZNG34-2023-NOV REGION: ALL

12.8 22068T238N1W00051202 - MBUTSHANA TO RETIEF STREET (PIETERMARITZBURG)

FROM MBUTSHANA, INTO AND ALONG P399 INTO ZM109, INTO MR139, INTO SWEETWATERS ROAD, INTO SWARTKOP ROAD, INTO MAYORS WALK (M80), INTO AND ALONG BERG STREET TO THE RANK AT THE CORNER OF RETIEF AND BERG STREET.

OUTBOUND

FROM RETIEF STREET TERMINAL INTO BERG STREET, LEFT INTO EAST STREET, LEFT INTO BOOM STREET, RIGHT INTO RETIEF STREET, LEFT INTO VICTORIA ROAD WHICH BECOMES WINSTON ROAD AND RIGHT INTO MAYORS WALK WHICH BECOMES SWARTKOP ROAD AND INTO SWEETWATERS ROAD (M80), INTO M139, INTO ZM109, INTO P399 AND PROCEED TO MBUTSHANA.

	transport Department: Transport Province of KwaZulu-Natal		GAZETTE LGKZNG34-2023-NOV REGION: ALL
1)	Application Number: APP0165993	2)	Gazette Number: LGKZNG34-2023-NOV
3)	Applicant: MC MBUYISA ID NO. 8602145843087 Association: MHLUMAYO TAXI ASSOCIATION	4)	Applicant Address: P.O BOX 898 LADYSMITH 3370
5)	Existing Licence Holder: NOT APPLICABLE ID NO. NOT APPLICABLE	6)	Existing Licence Holder Address: NOT APPLICABLE
7)	Type of application: NEW OPERATING LICENCE	8)	Operating Licence Number: NOTAVAILABLE
9)	Vehicle Type: MINIBUS	10)	1 X 15 (SEATED) + 0 (STANDING)
11)	Region: UTHUKELA		
12.1	2202DH2202DH00054592 - MHLUMAYO TAXI RANK TO KWA THUSHANE FROM MHLUMAYO TAXI RANK TO KWA THUSHANE, KWANOGEJANE, MAI HLONYANA, STRAIGHT TO WEENEN TAXI RANK (DNLY DROPPING OF PAS SCHOOL, LADYSMITH ROAD, TURN LEFT EZINKANTOLO, KWA SHEZI RESI NHLALAKAHLE MISSION, BACK TO LADYSMITH ROAD, TURN RIGHT MAH ROAD, TURN LEFT TO HELPMEKAAR ROAD, TURN LEFT TO N11 TO SHEPS STREET, INTO GROUP, BACK TO HYDE STREET AND FAIRDOUGH STREET CONVENT STREET (DROP OFF), TURN RIGHT TO MURCHISON STREET, TI QUEEN STREET, TO POORT ROAD, TURN LEFT BATTERY STREET TO HOS ROUTE.	SENGERS DENTS, FR ILABATHIN STONE RO T, TURN LI JRN LEFT	S ALLOWED) KWAMANKANDANE, TO NTOKOZWENI PRIMARY ROM EZINKANTOLO BACK TO LADYSMITH ROAD, TURN RIGHT II RESIDENTS NEAR HADEBE RESIDENTS, BACK TO LADYSMITH IAD, TURN LEFT TO FAIRDOUGH STREET TURN RIGHT TO HYDE EFT TO EGERTON DRIVE, TURN RIGHT TO DIAMANA STREET, TO ALEXANDRA STREET, TURN RIGHT TO LYLLE STREET, TO

	transport Department: Transport Province of KwaZulu-Natal		GAZETTE LGKZNG34-2023-NOV REGION: ALL
1)	Application Number: APP0165596	2)	Gazette Number: LGKZNG34-2023-NOV
3)	Applicant: NM SITHOLE ID NO. 4906145283085 Association: MIDLANDS TAXI ASSOCIATION	4)	Applicant Address: PO BOX 1038 MOOI RIVER 3300
5)	Existing Licence Holder: NOT APPLICABLE ID NO. NOT APPLICABLE	6)	Existing Licence Holder Address: NOT APPLICABLE
7) 9) 11)	Type of application: NEW OPERATING LICENCE Vehicle Type: MINIBUS Region: UMGUNGUNDLOVU	8) 10)	Operating Licence Number: NOTAVAILABLE 1 X 15 (SEATED) + 0 (STANDING)
12.1	2202DR2202DR00051933 - FROM APPROVED TAXI RANK IN MO	OOI RIVER TO APPROV	ED TAXI RANK IN HIDCOTE DIRECT AND RETURN
	FROM MOOI RIVER PKX0061, TURN TO MARKET STREET AND TURN RIGHT TO D167 INTO HIDCOTE KPX0087 LOADING ALO		ROAD, TURN RIGHT TO LAWRENCE ROAD AND ALONG P172 AND ETURN VIA THE SAME ROUTE.
12.2	2202DR22068T10051939 - FROM APPROVED TAXI RANK IN MC	DOI RIVER TO APPROV	ED TAXI RANK IN PIETERMARITZBURG DIRECT AND RETURN.
	FROM MOOI-RIVER STATION ROAD RANK (KPX 0061) INTO AN N3 AT R103 WHICH BECOMES MAIN ROAD AND PROCEED TO OFF PASSENGERS ON THE FORWARD JOURNEY AND PICKIN	THE TAXI RANK GENE	ROAD, INTO P1-7,INTO N3 AND PROCEED TO HOWICK. LEAVE THE RALLY ALONG BELL STREET AND SOMMER STREET (DROPPING S ON THE RETURN JOURNEY ONLY.
		BOSHOFF STREET, LE	LEFT INTO N3 AND PROCEED TO PIETERMARITZBURG DIRECT, FT INTO LONGMARKET STREET, LEFT INTO GARFIELD STREET, 3) OFF GREYTOWN ROAD.
	8.1 MOOI-RIVER TO PIETERMARITZBURG - RETURN ROUTE		
	FROM DORPSPRUIT RANK (KPC 0033) INTO AND ALONG GRE ROUTE IN RESERVE.	YTOWN ROAD, LEFT IN	NTO THE N3 AND PROCEED TO MOOI-RIVER ALONG THE FORWARD
12.3	2202DR2202DR00051935 - FROM APPROVED TAXI RANK IN MO	OOI RIVER TO APPROV	ED TAXI RANK IN HLATHIKHULU DIRECT AND RETURN.
	FROM MOOI RIVER TAXI RANK KPX 0088 TO P1-7, PROCEED A	ALONG P19 ALONG P16	9 TO HLATHIKHULU TAXI RANK AND RETURN OFF LOADING AND
12.4	2202DR2202DR00051936 - FROM APPROVED TAXI RANK IN MO	OOI RIVER TO APPROV	ED TAXI RANK IN NOTTINGHAM ROAD DIRECT AND RETURN
	FROM MOOI RIVER KPX0063, PROCEED ALONG P1-7 TO MR10 ROUTE AND RETURN WITH THE SAME ROUTE.	6 INTO NOTTINGHAM F	ROAD TAXI RANK KPX0041, LOADING AND OFF LOADING ALONG THE
12.5	2202DQ2202DR00051937 - BRUNTVILLE TO MOOIRIVIER		
	KPX0064, LOADING AND OFF LOADING ALONG THE ROUTE A		F INTO R103, AND TURN LEFT TO LAWLENCE ROAD INTO TAXI RANK
	ALTERNATIVE PROCEED WITH 14.1 AND TURN RIGHT TO MAIN ROAD INTO I	KPX0085, BRUNTVILLE	CLUSTER BOX.
12.6	2202DR2202EN10051938 - FROM APPROVED TAXI RANK IN MO	OOI RIVER TO APPROV	ED TAXI RANK IN ESCOURT AND RETURN.
	FROM MOOI RIVER TAXI RANK KPX0064 TO P1-7, PROCEED A INTO ALEXANDRA STREET TAXI RANK, ESTCOURT.	LONG P1-8 ALONG LON	NE STREET AND TURN RIGHT TO CORNER STREET AND TURN LEFT
	ALTERNATIVE.		
	FROM P1/8 ALONG LOWN STREET, TURN RIGHT TO DRUMMC LOADING AND LOADING ALONG THE ROUTE AND RETURN W		
12.7	2202DR2202DR00051932 - FROM APPROVED TAXI RANK IN MO	OOI RIVER TO APPROV	ED TAXI RANK IN RIETVLEI DIRECT AND RETURN
	FROM MOOI RIVER KPX 0064 TO P17, PROCEED ALONG P14.2 WITH THE SAME ROUTE TO TAXI RANK KPX0064.	2 TO KPX 0085 RIETVLE	EI OFF LOADING AND LOADING ALONG THE ROUTE AND RETURN
12.8	2202DR2202DR00051930 - CONDITIONS / RESTRICTIONS 1.PASSENGERS MAY BE PICKED UP AND / OR SET DOWN ON	ILY AT DESIGNATED TA MITTED WITHOUT THE V	XXI RANKS OR TAXI STOPS, WHICH SHALL EXCLUDE BUS STOPS WRITTEN PERMISSION OF THE LANDLORD, A COPY OF WHICH
	3. WITHOUT HAVING ENTERED INTO AN AGREEMENT WITH O' ACT 22 OF 2000, THE PICKING UP OR SETTING DOWN OF PAS BE SUPPLIED TO THE BOARD.	SSENGERS ON SUCH F	A COMMON ROUTE, AS CONTEMPLATED BY SECTION 88 (2)(B) OF ROUTE IS NOT PERMITTED. A COPY OF SUCH AGREEMENT MUST
	RANK, EXCESS VEHICLES MUST BE PARKED ELSEWHERE AT 5.RANK PERMITS OR LETTERS OF AUTHORITY MUST BE PRO TOWNS AND CITIES AND IN PARTICULAR PIETERMARITZBUR 6.THE ALLOCATION OF ANY ROUTE OR PORTION OF A ROUT GOOD FAITH AND THAT SUCH ROUTE WILL BE INVALID SHOU	T DESIGNATED HOLDIN DDUCED IN RESPECT O GG AND GREYTOWN 'E IS SUBJECT TO THE ULD IT TRANSPIRE THA NCORRECT OR FALSE	F ALL RANKS IN MUNICIPAL AREAS, IN PARTICULAR MAJOR CONDITION THAT IT HAS BEEN APPROVED AND ALLOCATED IN IT THE ROUTE OR PORTION THEREOF WILL, OR HAS CAUSED INFORMATION SUPPLIED TO THE BOARD, OR AS A RESULT OF AN
12.9	2202DR2202C710051934 - FROM APPROVED TAXI RANK IN MC	OOI RIVER TO APPROV	ED TAXI RANK IN GREYTOWN DIRECT AND RETURN
	FROM MOOI RIVER TAXI RANK KPX0064 TO P1-7, PROCEED A		

		transport Department: Transport Province of KwaZulu-Natal		GAZETTE LGKZNG34-2023-NOV REGION: ALL
1)	Application Nun	nber: APP0165593	2)	Gazette Number: LGKZNG34-2023-NOV
3)	Applicant: NM S ID NO. 49061452 Association: MI		4)	Applicant Address: PO BOX 1038 MOOI RIVER 3300
5)	Existing Licence ID NO. NOT APF	Holder: NOT APPLICABLE PLICABLE	6)	Existing Licence Holder Address: NOT APPLICABLE
7)	Type of applicat	ion: NEW OPERATING LICENCE	8)	Operating Licence Number: NOTAVAILABLE
9)	Vehicle Type: M	INIBUS	10)	1 X 15 (SEATED) + 0 (STANDING)
11)	Region: UMGUN	IGUNDLOVU		
12.1	FROM BRUNTVI	0051937 - BRUNTVILLE TO MOOIRIVIER LLE CLUSTER BOX, PROCEED ALONG MAIN R NG AND OFF LOADING ALONG THE ROUTE AN		INTO R103, AND TURN LEFT TO LAWLENCE ROAD INTO TAXI RANK
	PROCEED WITH	14.1 AND TURN RIGHT TO MAIN ROAD INTO K		
12.2	FROM MOOI RIV			ED TAXI RANK IN RIETVLEI DIRECT AND RETURN
12.3	2202DR2202DR0	0051933 - FROM APPROVED TAXI RANK IN MC	OOI RIVER TO APPROV	ED TAXI RANK IN HIDCOTE DIRECT AND RETURN
		ER PKX0061, TURN TO MARKET STREET AND D167 INTO HIDCOTE KPX0087 LOADING ALON		ROAD, TURN RIGHT TO LAWRENCE ROAD AND ALONG P172 AND
12.4				ET TAXI RANK IN NOTTINGHAM ROAD DIRECT AND RETURN
	ROUTE AND RE	TURN WITH THE SAME ROUTE.		OAD TAXI RANK KPX0041, LOADING AND OFF LOADING ALONG THE
12.5	2202DR2202EN1	0051938 - FROM APPROVED TAXI RANK IN MC	OOI RIVER TO APPROV	ED TAXI RANK IN ESCOURT AND RETURN.
	INTO ALEXANDF	ER TAXI RANK KPX0064 TO P1-7,PROCEED AL RA STREET TAXI RANK, ESTCOURT.	LONG P1-8 ALONG LON	IE STREET AND TURN RIGHT TO CORNER STREET AND TURN LEFT
	ALTERNATIVE.			
		NG LOWN STREET, TURN RIGHT TO DRUMMO OADING ALONG THE ROUTE AND RETURN WI		TO CORNER STREET INTO ALEXANDRA STREET TAXI RANK,
12.6	2202DR2202C71	0051934 - FROM APPROVED TAXI RANK IN MO	OI RIVER TO APPROV	ED TAXI RANK IN GREYTOWN DIRECT AND RETURN
		ER TAXI RANK KPX0064 TO P1-7, PROCEED A NG ALONG THE ROUTE.	LONG P14.1 TO P14.2	TO GREYTOWN AND RETURN WITH THE SAME ROUTE, LOADING
12.7	2202DR2202DR0	0051935 - FROM APPROVED TAXI RANK IN MC	OOI RIVER TO APPROV	ED TAXI RANK IN HLATHIKHULU DIRECT AND RETURN.
	FROM MOOI RIV		LONG P19 ALONG P16	9 TO HLATHIKHULU TAXI RANK AND RETURN OFF LOADING AND
12.8			OI RIVER TO APPROVI	ED TAXI RANK IN PIETERMARITZBURG DIRECT AND RETURN.
	N3 AT R103 WHI		THE TAXI RANK GENE	ROAD, INTO P1-7,INTO N3 AND PROCEED TO HOWICK. LEAVE THE RALLY ALONG BELL STREET AND SOMMER STREET (DROPPING S ON THE RETURN JOURNEY ONLY.
	LEAVING THE N		BOSHOFF STREET, LEI	LEFT INTO N3 AND PROCEED TO PIETERMARITZBURG DIRECT, FT INTO LONGMARKET STREET, LEFT INTO GARFIELD STREET, 3) OFF GREYTOWN ROAD.
	8.1 MOOI-RIVER	TO PIETERMARITZBURG - RETURN ROUTE		
	FROM DORPSPE ROUTE IN RESE		YTOWN ROAD, LEFT IN	ITO THE N3 AND PROCEED TO MOOI-RIVER ALONG THE FORWARD
12.9	2202DR2202DR0 1.PASSENGERS 2.ENTRY OR RA MUST BE SUPPL 3.WITHOUT HAV	0051930 - CONDITIONS / RESTRICTIONS MAY BE PICKED UP AND / OR SET DOWN ONL NKING ON PRIVATE PROPERTY IS NOT PERMI JED TO THE BOARD. ING ENTERED INTO AN AGREEMENT WITH OT	ITTED WITHOUT THE V	XI RANKS OR TAXI STOPS, WHICH SHALL EXCLUDE BUS STOPS VRITTEN PERMISSION OF THE LANDLORD, A COPY OF WHICH A COMMON ROUTE, AS CONTEMPLATED BY SECTION 88 (2)(B) OF
	ACT 22 OF 2000, BE SUPPLIED TO 4.AT RANKS, WH RANK, EXCESS 5.RANK PERMIT	THE PICKING UP OR SETTING DOWN OF PAS D THE BOARD. IETHER ON-STREET OR OFF-STREET, ONLY T VEHICLES MUST BE PARKED ELSEWHERE AT S OR LETTERS OF AUTHORITY MUST BE PROI	SENGERS ON SUCH R THE TAXIS THAT CAN E DESIGNATED HOLDIN DUCED IN RESPECT O	OUTE IS NOT PERMITTED. A COPY OF SUCH AGREEMENT WUST
	6.THE ALLOCAT GOOD FAITH AN CONFLICT DUE	ID THAT SUCH ROUTE WILL BE INVALID SHOU TO IT HAVING BEEN APPROVED BASED ON IN H INSTANCE THE OPERATING LICENSE MUST	E IS SUBJECT TO THE ILD IT TRANSPIRE THA ICORRECT OR FALSE I	CONDITION THAT IT HAS BEEN APPROVED AND ALLOCATED IN T THE ROUTE OR PORTION THEREOF WILL, OR HAS CAUSED NFORMATION SUPPLIED TO THE BOARD, OR AS A RESULT OF AN E BOARD FOR CORRECTION.
12.10	2202DR2202DR0	0051931 - CHARTER SERVICE		
	FROM MOOI-RIV	ER TAXI RANK TO POINT WITHIN THE PROVIN	ICE OF KZN ONLY. NO	PICKING UP OR SETTING DOWN OF PASSENGERS END ROUTE.

		transport Department: Transport		GAZETTE LGKZNG34-2023-NOV
	And States	Province of KwaZulu-Natal		REGION: ALL
1)	Application Nu	mber: APP0165541	2)	Gazette Number: LGKZNG34-2023-NOV
3)	Applicant: NA N ID NO. 6905165 Association: HI		4)	Applicant Address: JACOBS MENS HOSTEL BLOCK F ROOM 15 DURBAN 4032
5)	Existing Licenc ID NO. NOT API	e Holder: NOT APPLICABLE PLICABLE	6)	Existing Licence Holder Address: NOT APPLICABLE
7)	Type of applica	tion: NEW OPERATING LICENCE	8)	Operating Licence Number: 1366085
9) 11)	Vehicle Type: M Region: HARRY		10)	1 X 13 (SEATED) + 0 (STANDING)
12.1	FROM HIGHFLA ALONG THE (M4 TAXI RANK AS F	4) SOUTHERN FREEWAY, TURN LEFT INTO MOORI FOLLOWS:	E ROAD AND PROC	E, LEFT INTO N2 AND PROCEED TO DURBAN, ENTERING DURBAN EED TO RANK 100A IN SYDNEY ROAD AND RETURN TO HIGHFLATS
		ROAD TAXI RANK, RIGHT INTO CANBERRA ROAD TE DIRECTION TO HIGHFLATS TAXI RANK.	OR MC DONALD R	DAD, RIGHT INTO GALE STREET AND PROCEED AS PER ROUTE 1
				RE ROAD, RIGHT INTO WARWICK AVENUE, LEFT INTO ETNA LANE HE SAME ROUTES TO HIGHFLATS.
12.2	FROM HIGH FLA RICHMOND AND ROAD, LEFT IN STREET, RIGHT	D RETURN TO R56 AND PROCEED TO PIETERMAR TO COMMERCIAL ROAD, RIGHT INTO LONGMARKE	ITZBURG, ENTERIN ET STREET, LEFT IN	6 AND PROCEED TO PORT SHEPSTONE ROAD TAXI RANK IN IG PIETERMARITZBURG ALONG RICHMOND ROAD, ALEXANDRA ITO OLD MARKET TAXI RANK AND RETURN ALONG LONGMARKET OMMERCIAL ROAD AND RETURN TO HIGHFLATS ALONG THE SAME
12.3	2100HE22066O1	10048951 - HIGHFLATS TO UMZINTO		
	FROM HIGHFLA	TS TAXI RANK, TURNS LEFT INTO R612 AND PROC	CEED TO UMZINTO	TAXI RANK AND RETURN ALONG THE SAME ROUTE.
12.4	2100HE22066V1	0048953 - HIGHFLATS TO ST FAITHS.		
	FROM HIGHFLA	TS TAXI RANK TO ST FAITHS TAXI RANK ALONG F	68 AND RETURN.	
12.5	FROM HIGHFLA	10048950 - HIGHFLATS TO IXOPO ITS TAXI RANK INTO ALONG R612 TO IXOPO, LEFT KI RANK ALONG THE SAME ROUTE.	INTO MAIN STREE	T TO THE IXOPO TAXI RANK IN MAIN STREET AND RETURN TO
12.6	KZPRERC27502	284 - HIGHFLATS TO PORT SHEPSTONE		
	BATSTONES DF	RIFT, AFTER CROSSING THE UMZIMKHULU RIVER	BRIDGE TURN LEF	ONTINUE STRAIGHT TO PORT SHEPSTONE TURN RIGHT T INTO SUGAR MILL ROAD P464 NELSON MANDELA DRIVE FONE TAXI RANK. RETURN TO HIGHFLATS TAXI RANK.
12.7	KZPRERC27504	80 - HIGHFLATS TO DURBAN		
	(R603) PROCEE PINETOWN, DR ROAD, TURN LE NTULI ROAD (A	D UNTIL YOU JOIN N3 TO DURBAN, PROCEED ON OP PASSENGERS ONLY ON JOSIAH GUMEDE ROA EFT INTO M13, JOIN THE N3 TO DURBAN, SLIDE LE	THE N3, TURN LEF AD (OPPOSITE KFC) FT INTO N OLD DU	P113, TURN RIGHT INTO R56, TURN RIGHT INTO UMLAAAS ROAD T INTO M13, TURN LEFT TO JOIN JOSIAH GUMEDE ROAD TO , CONTINUE ON JOSIAH GUMEDE TURN RIGHT TO CROMPTON TCH ROAD, TURN RIGHT INTO MARKET ROAD, RIGHT INTO CHRIS (AVENUE/JULIUS NYERERE, LEFT INTO ETNA LANE TAXI RANK

	transport Department: Transport Province of KwaZulu-Natal		GAZETTE LGKZNG34-2023-NOV REGION: ALL
1)	Application Number: APP0166131	2)	Gazette Number: LGKZNG34-2023-NOV
3)	Applicant: SM MKHIZE ID NO. 0101245225087 Association: INANDA-CROSSROADS TAXI ASSOCIATION	4)	Applicant Address: 18260 INANDA MISSION INANDA DURBAN 4310
5)	Existing Licence Holder: BB NDLOVU ID NO. 7310235673080	6)	Existing Licence Holder Address: PO BOX43541 INANDI 4310
7)	Type of application: DECEASED TRANSFER	8)	Operating Licence Number: LGKZN1403000037
9)	Vehicle Type: MINIBUS	10)	1 X 15 (SEATED) + 0 (STANDING)
11)	Region: GREATER NORTH		
12.1	22060A22060A00054664 - FROM EMTSHEBENI TAXI RANK USING ROUTE EMTSHEBHENI TAXI RANK AND TO AREAS DESCRIBED ABOVE TO TONG RIGHT MALANDELA ROAD, INTO HANSLET ROAD, RIGHT ABERDARE DRI LEFT R102, TURN RIGHT PHOENIX HIGHWAY, LEFT R102, RIGHT INANDA AROUND AT THE RANK AND PROCEED ON IRELAND STREET, RIGHT INAN RANK AND RETURN BACK ON THE SAME ROUTE TO VERULAM TAXI RAN ROAD, RIGHT INTO M25 ALONG M25, LEFT INTO R102, TURN RIGHT PHOI STREET DROP OFF AT VERULAM TAXI RANK AND RETURN THE SAME RO	AAT TAXI R VE, RIGHT F ROAD, LEF NDA, RIGHT IK PROCEEI ENIX HIGHV	PHOENIX HIGHWAY, PASS MAHATMA GHANDI MEMORIAL HOSPITAL T IRELAND STREET, DROP OFF AT VERULAM TAXI RANK, TURN R102, LEFT INTO MARKET LANE AND PROCEED TO TONGAAT TAXI D ALONG NTOKOZO ROAD, RIGHT MUSA ROAD, RIGHT MALANDELA

		transport		GAZETTE
Q		Department:		LGKZNG34-2023-NOV
		Transport		REGION: ALL
	SALAN SALAR	Province of KwaZulu-Natal		REGION: ALL
1)	Application Nu	nber: APP0165475	2)	Gazette Number: LGKZNG34-2023-NOV
3)	Applicant: PN Z		4)	Applicant Address:
	ID NO. 7006230 Association: M	335085 AHLABATHINI-ULUNDI TRANS. ASSOCIATION		P O BOX 12 ULUNDI 3838
5)	Existing Licenc ID NO. NOT API	e Holder: NOT APPLICABLE PLICABLE	6)	Existing Licence Holder Address: NOT APPLICABLE
7)	Type of applica	tion: NEW OPERATING LICENCE	8)	Operating Licence Number: LGKZN0803001242
9)	Vehicle Type: N	IINIBUS	10)	1 X 15 (SEATED) + 0 (STANDING)
11)	Region: ZULUL	AND		
12.1	2206YH21004R1	0051909 - ULUNDI TO DURBAN		
	STRAIGHT INTO TURN RIGHT IN ARGYLE STREE) N3. PROCEED ALONG N3 UNTIL DURBAN, TURN LEFT IN TO OSBORNE TAXI RANK (DURBAN STATION) OFF-LOAD	ITO ALICE S AND LOAD, GE INTO N2	ROCEED LEFT ALONG R66 UNTIL JOINING DOKODWENI RAM PLAZA ITREET AND OFF-LOAD, TURN RIGHT UMNGENI ROAD (R102) AND PROCEED WITH STAMFORT HILL ROAD AND TURN RIGHT INTO NORTH OR PROCEED WITH M4 NORTH AND JOIN N2 NORTH AT IE.
12.2	2206YH2207XJ1	0051905 - ULUNDI TO EMPANGENI		
	BIYELA STREET			O KIND DINIZULU HIGHWAY (R66) AND JOIN R34 AND TURN INTO AXWELL OLD TAXI RANK LOAD AND OFF-LOAD. RETURN TO ULUNDI
12.3	2206YH2206Y41	0051906 - ULUNDI TO MELMOTH		
	FROM ULUNDI I MELMOTH, TUR	PLAZA TAXI RANK JOIN PRINCESS MAGOGO ROAD AND F IN LEFT INTO VICTORIA STREET INTO MELMOTH TAXI RA	PROCEED T NK. RETUR	O KIND DINIZULU HIGHWAY (R66) AND JOIN R34, TURN LEFT TO RN TO ULUNDI PLAZA TAXI RANK USING THE SAME ROUTE.
12.4	2206YH2207J51	0051907 - ULUNDI TO VRYHEID		
	PROCEED ALO	NG THE ROAD INTO VRYHEID AND JOIN CHURCH STREET	INTO VRY	O KIND DINIZULU HIGHWAY (R66). TURN LEFT INTO R34 AND HEID PLAZA TAXI RANK, OFF-LOAD AND LOAD. PROCEED TO URN TO ULUNDI PLAZA TAXI RANK USING THE SAME ROUTE.
12.5	2206YH22076I10	0051908 - ULUNDI TO NONGOMA		
		PLAZA TAXI RANK JOIN PRINCESS MAGOGO ROAD AND F OFF-LOAD AND LOAD. RETURN TO ULUNDI PLAZA TAXI I		O KIND DINIZULU HIGHWAY, TURN RIGHT INTO R66 AND PROCEED G THE SAME ROUTE.
12.6	2206YH2209QU	10051910 - ULUNDI TO MANDINI		
	FROM ULUNDI F GINGINDLOVU, SAME ROUTE.	PLAZA TAXI RANK JOIN PRINCESS MAGOGO ROAD AND J TURN RIGHT INTO MANDINI ROAD AND PROCEED TO MA	ioin R66, pi Indini plaz	ROCEED UNTIL JOINING R102 AND TURN RIGHT PASSING A TAXI RANK. RETURN TO ULUNDI PLAZA TAXI RANK USING THE
12.7	2206YH11008Z1	0051912 - ULUNDI TO JOHANNESBURG		
	PASSING VOLK EAST TURNING	RUST AND JOIN N3 NORTH AND TURN LEFT INTO VOSLO	ORUS TAXI	OUTH, PROCEED AND JOIN R34 NORTH, JOIN N11 NORTH TO R23 RANK, OFFLOAD AND REJOIN N3 NORTH. JOIN M1 NORTH INTO M2 S STREET AND TURN LEFT INTO WANDERERS STREET, PARK CITY HE SAME ROUTE.
12.8	2206YH2207EP1	10051913 - ULUNDI TO NKANDLA		
	FROM ULUNDI I PROCEED TO N	PLAZA TAXI RANK JOIN PRINCESS MAGOGO ROAD AND J KANDLA TAXI RANK, OFF-LOAD AND LOAD. RETURN TO	IOIN R66 SC ULUNDI PL	OUTH AND JOIN R68 NORTH. TURN LEFT INTO NKANDLA ROAD AND AZA TAXI RANK USING THE SAME ROUTE.
12.9	2206YH2206YH0	00051915 - ULUNDI TO NQUTHU VIA BABANANGO		
				OUTH AND JOIN R68 TO BABANANGO, OFF-LOAD AT BABANANGO RETURN BACK TO ULUNDI PLAZA TAXI RANK USING THE SAME

		transport		GAZETTE
9		Department:		LGKZNG34-2023-NOV
Ę	ALL DE LE CALL	Transport Province of KwaZulu-Natal		REGION: ALL
1)	Application Nun	nber: APP0164893	2)	Gazette Number: LGKZNG34-2023-NOV
3)	Applicant: D NT ID NO. 72121103 Association: MA		4)	Applicant Address: P O BOX 1118 ULUNDI 3838
5)	Existing Licence ID NO. 69081956	e Holder: BN NTSHANGASE 604085	6)	Existing Licence Holder Address: P O BOX 1118 ULUNDI 3838
7)	Type of applicat	tion: DECEASED TRANSFER AND NEW OPERATING	8)	Operating Licence Number: LGKZN0803000955
9)	Vehicle Type: M		10)	1 X 15 (SEATED) + 0 (STANDING)
11)	Region: ZULULA	0051909 - ULUNDI TO DURBAN		
12.1				
	STRAIGHT INTO TURN RIGHT INT ARGYLE STREE	N3. PROCEED ALONG N3 UNTIL DURBAN, TURN LEFT INTO A TO OSBORNE TAXI RANK (DURBAN STATION) OFF-LOAD AND	ALICE S LOAD, NTO N2	ROCEED LEFT ALONG R66 UNTIL JOINING DOKODWENI RAM PLAZA TREET AND OFF-LOAD, TURN RIGHT UMNGENI ROAD (R102) AND PROCEED WITH STAMFORT HILL ROAD AND TURN RIGHT INTO NORTH OR PROCEED WITH M4 NORTH AND JOIN N2 NORTH AT E.
12.2	2206YH2207XJ10	0051905 - ULUNDI TO EMPANGENI		
	BIYELA STREET			O KIND DINIZULU HIGHWAY (R66) AND JOIN R34 AND TURN INTO XWELL OLD TAXI RANK LOAD AND OFF-LOAD. RETURN TO ULUNDI
12.3	2206YH2206Y41	0051906 - ULUNDI TO MELMOTH		
	MELMOTH, TURI	N LEFT INTO VICTORIA STREET INTO MELMOTH TAXI RANK.		O KIND DINIZULU HIGHWAY (R66) AND JOIN R34, TURN LEFT TO IN TO ULUNDI PLAZA TAXI RANK USING THE SAME ROUTE.
12.4	2206YH2207J510	0051907 - ULUNDI TO VRYHEID		
	PROCEED ALON	IG THE ROAD INTO VRYHEID AND JOIN CHURCH STREET INT	TO VRYI	O KIND DINIZULU HIGHWAY (R66). TURN LEFT INTO R34 AND HEID PLAZA TAXI RANK, OFF-LOAD AND LOAD. PROCEED TO JRN TO ULUNDI PLAZA TAXI RANK USING THE SAME ROUTE.
12.5	2206YH22076I10	051908 - ULUNDI TO NONGOMA		
	TO NONGOMA, O	OFF-LOAD AND LOAD. RETURN TO ULUNDI PLAZA TAXI RAN		O KIND DINIZULU HIGHWAY, TURN RIGHT INTO R66 AND PROCEED
12.6	2206YH2209QU1	10051910 - ULUNDI TO MANDINI		
		PLAZA TAXI RANK JOIN PRINCESS MAGOGO ROAD AND JOIN TURN RIGHT INTO MANDINI ROAD AND PROCEED TO MANDI		ROCEED UNTIL JOINING R102 AND TURN RIGHT PASSING A TAXI RANK. RETURN TO ULUNDI PLAZA TAXI RANK USING THE
12.7	2206YH11008Z10	0051912 - ULUNDI TO JOHANNESBURG		
	PASSING VOLKE	RUST AND JOIN N3 NORTH AND TURN LEFT INTO VOSLOORU	JS TAXI /ILLIERS	UTH, PROCEED AND JOIN R34 NORTH, JOIN N11 NORTH TO R23 RANK, OFFLOAD AND REJOIN N3 NORTH. JOIN M1 NORTH INTO M2 5 STREET AND TURN LEFT INTO WANDERERS STREET, PARK CITY 1E SAME ROUTE.
12.8	2206YH2207EP1	0051913 - ULUNDI TO NKANDLA		
	PROCEED TO N	KANDLA TAXI RANK, OFF-LOAD AND LOAD. RETURN TO ULU		UTH AND JOIN R68 NORTH. TURN LEFT INTO NKANDLA ROAD AND AZA TAXI RANK USING THE SAME ROUTE.
12.9	2206YH2206YH0	0051915 - ULUNDI TO NQUTHU VIA BABANANGO		
				UTH AND JOIN R68 TO BABANANGO, OFF-LOAD AT BABANANGO RETURN BACK TO ULUNDI PLAZA TAXI RANK USING THE SAME

		transport Department: Transport Province of KwaZulu-Natal		GAZETTE LGKZNG34-2023-NOV REGION: ALL
1)	Application Num	ber: APP0164890	2)	Gazette Number: LGKZNG34-2023-NOV
3)	Applicant: D NTS ID NO. 72121103 Association: MA		4)	Applicant Address: P O BOX 118 ULUNDI 3838
5)	Existing Licence	Holder: BN NTSHANGASE 04085	6)	Existing Licence Holder Address: P O BOX 1118 ULUNDI 3838
7)	Type of application	on: DECEASED TRANSFER	8)	Operating Licence Number: LGKZN0803001520
9)	Vehicle Type: M	NIBUS	10)	1 X 15 (SEATED) + 0 (STANDING)
11)	Region: ZULULA	ND		
12.1	2206YH2207XJ10	051905 - ULUNDI TO EMPANGENI		
	BIYELA STREET			O KIND DINIZULU HIGHWAY (R66) AND JOIN R34 AND TURN INTO AXWELL OLD TAXI RANK LOAD AND OFF-LOAD. RETURN TO ULUNDI
12.2	2206YH2206Y410	051906 - ULUNDI TO MELMOTH		
				O KIND DINIZULU HIGHWAY (R66) AND JOIN R34, TURN LEFT TO RN TO ULUNDI PLAZA TAXI RANK USING THE SAME ROUTE.
12.3	2206YH2207J510	051907 - ULUNDI TO VRYHEID		
	PROCEED ALON	G THE ROAD INTO VRYHEID AND JOIN CHURCH STREET	INTO VRY	O KIND DINIZULU HIGHWAY (R66). TURN LEFT INTO R34 AND HEID PLAZA TAXI RANK, OFF-LOAD AND LOAD. PROCEED TO URN TO ULUNDI PLAZA TAXI RANK USING THE SAME ROUTE.
12.4	2206YH22076I100	051908 - ULUNDI TO NONGOMA		
		AZA TAXI RANK JOIN PRINCESS MAGOGO ROAD AND PI)FF-LOAD AND LOAD. RETURN TO ULUNDI PLAZA TAXI R		O KIND DINIZULU HIGHWAY, TURN RIGHT INTO R66 AND PROCEED G THE SAME ROUTE.
12.5	2206YH2209QU1	0051910 - ULUNDI TO MANDINI		
				ROCEED UNTIL JOINING R102 AND TURN RIGHT PASSING ZA TAXI RANK. RETURN TO ULUNDI PLAZA TAXI RANK USING THE
12.6	2206YH2207EP10	0051913 - ULUNDI TO NKANDLA		
		LAZA TAXI RANK JOIN PRINCESS MAGOGO ROAD AND JO CANDLA TAXI RANK, OFF-LOAD AND LOAD. RETURN TO U		OUTH AND JOIN R68 NORTH. TURN LEFT INTO NKANDLA ROAD AND AZA TAXI RANK USING THE SAME ROUTE.
12.7	2206YH2206YH00	0051915 - ULUNDI TO NQUTHU VIA BABANANGO		
				OUTH AND JOIN R68 TO BABANANGO, OFF-LOAD AT BABANANGO RETURN BACK TO ULUNDI PLAZA TAXI RANK USING THE SAME

		transport		GAZETTE
9		Department:		LGKZNG34-2023-NOV
4	AND AND A SUM	Transport Province of KwaZulu-Natal		REGION: ALL
1)	Application Nun	nber: APP0164888	2)	Gazette Number: LGKZNG34-2023-NOV
3)	Applicant: D NT ID NO. 72121103 Association: MA		4)	Applicant Address: P O BOX 1118 ULUNDI 3838
5)	Existing Licence ID NO. 69081956	e Holder: BN NTSHANGASE 604085	6)	Existing Licence Holder Address: P O BOX 1118 ULUNDI 3838
7)	Type of applicat	tion: DECEASED TRANSFER AND NEW OPERATING	8)	Operating Licence Number: LGKZN0803000011
9)	Vehicle Type: M Region: ZULULA		10)	1 X 15 (SEATED) + 0 (STANDING)
11)	-	0051909 - ULUNDI TO DURBAN		
12.1				ROCEED LEFT ALONG R66 UNTIL JOINING DOKODWENI RAM PLAZA
	STRAIGHT INTO TURN RIGHT INT ARGYLE STREE	N3. PROCEED ALONG N3 UNTIL DURBAN, TURN LEFT INTO A TO OSBORNE TAXI RANK (DURBAN STATION) OFF-LOAD AND	ALICE S LOAD, NTO N2	TREET AND OFF-LOAD, TURN RIGHT UMNGENI ROAD (R102) AND PROCEED WITH STAMFORT HILL ROAD AND TURN RIGHT INTO NORTH OR PROCEED WITH M4 NORTH AND JOIN N2 NORTH AT
12.2	2206YH2207XJ10	0051905 - ULUNDI TO EMPANGENI		
	BIYELA STREET			O KIND DINIZULU HIGHWAY (R66) AND JOIN R34 AND TURN INTO XWELL OLD TAXI RANK LOAD AND OFF-LOAD. RETURN TO ULUNDI
12.3	2206YH2206Y41	0051906 - ULUNDI TO MELMOTH		
	MELMOTH, TURI	N LEFT INTO VICTORIA STREET INTO MELMOTH TAXI RANK.		O KIND DINIZULU HIGHWAY (R66) AND JOIN R34, TURN LEFT TO IN TO ULUNDI PLAZA TAXI RANK USING THE SAME ROUTE.
12.4	2206YH2207J510	0051907 - ULUNDI TO VRYHEID		
	PROCEED ALON	IG THE ROAD INTO VRYHEID AND JOIN CHURCH STREET INT	TO VRYI	O KIND DINIZULU HIGHWAY (R66). TURN LEFT INTO R34 AND HEID PLAZA TAXI RANK, OFF-LOAD AND LOAD. PROCEED TO JRN TO ULUNDI PLAZA TAXI RANK USING THE SAME ROUTE.
12.5	2206YH22076I10	051908 - ULUNDI TO NONGOMA		
		PLAZA TAXI RANK JOIN PRINCESS MAGOGO ROAD AND PRO OFF-LOAD AND LOAD. RETURN TO ULUNDI PLAZA TAXI RAN		O KIND DINIZULU HIGHWAY, TURN RIGHT INTO R66 AND PROCEED
12.6	2206YH2209QU1	10051910 - ULUNDI TO MANDINI		
		PLAZA TAXI RANK JOIN PRINCESS MAGOGO ROAD AND JOIN TURN RIGHT INTO MANDINI ROAD AND PROCEED TO MANDI		ROCEED UNTIL JOINING R102 AND TURN RIGHT PASSING A TAXI RANK. RETURN TO ULUNDI PLAZA TAXI RANK USING THE
12.7	2206YH11008Z10	0051912 - ULUNDI TO JOHANNESBURG		
	PASSING VOLKE	RUST AND JOIN N3 NORTH AND TURN LEFT INTO VOSLOORU	JS TAXI /ILLIERS	UTH, PROCEED AND JOIN R34 NORTH, JOIN N11 NORTH TO R23 RANK, OFFLOAD AND REJOIN N3 NORTH. JOIN M1 NORTH INTO M2 S STREET AND TURN LEFT INTO WANDERERS STREET, PARK CITY IE SAME ROUTE.
12.8	2206YH2207EP1	0051913 - ULUNDI TO NKANDLA		
	PROCEED TO N	KANDLA TAXI RANK, OFF-LOAD AND LOAD. RETURN TO ULU		UTH AND JOIN R68 NORTH. TURN LEFT INTO NKANDLA ROAD AND AZA TAXI RANK USING THE SAME ROUTE.
12.9	2206YH2206YH0	0051915 - ULUNDI TO NQUTHU VIA BABANANGO		
				UTH AND JOIN R68 TO BABANANGO, OFF-LOAD AT BABANANGO RETURN BACK TO ULUNDI PLAZA TAXI RANK USING THE SAME

		transport Department: Transport		GAZETTE LGKZNG34-2023-NOV
~	ALL DE LAND	Province of KwaZulu-Natal		REGION: ALL
1)	Application Nur	nber: APP0164743	2)	Gazette Number: LGKZNG34-2023-NOV
3)	Applicant: PW H ID NO. 72101058 Association: MI		4)	Applicant Address: 2741 GCWABE ROAD TUMBLEWEED HOWICK
5)	Existing Licence ID NO. NOT APP	e Holder: NOT APPLICABLE PLICABLE	6)	3290 Existing Licence Holder Address: NOT APPLICABLE
7)	Type of applicat	tion: NEW OPERATING LICENCE	8)	Operating Licence Number: NOTAVAILABLE
9)	Vehicle Type: M		10)	1 X 15 (SEATED) + 0 (STANDING)
11) 12.1	Region: UMGUN	0051237 - MPOPHOMENI TO PIETERMARITZBURG		
12.1				INTO (R617) BOSTON ROAD AND THEN PROCEED TILL TURN
				(2) TO MASUKWANE TAXI RANK IN PIETERMARITZBURG.
	TILL HOWICK AN			FT TO JOIN (N3) FREEWAY (WEST BOUND) AND THEN PROCEED 617) BOSTON ROAD AND THEN OPERATE AS PER FORWARD
	BOSHOFF STRE	D FROM PICKING UP ON FORWARD ROUTE BETWEEN ET, ONLY PICK UP MPOPHOMENI AND INTENDED PAS ASSENGERS TO BE DROPPED OFF ALONG THE ROUT	SENGERS ON	I ROAD AND CHURCH STREET, BUT AT SELGRO CENTRE ALONG _Y AND CONVEY THEM TO MASUKWANE TAXI RANK FREE OF HE TAXI STOPS DESIGNATED BY THE MUNICIPALITY.
12.2	22068A22068300	0051236 - HOWICK TO MPOPHOMENI		
	PASS THE FOLL ROAD, TURN RIG STORES, TUMBI CHRIS HANI HIG PASS MPOPHOI	OWING LOCATIONS SARMCOL, MIDLANDS HOSPITAL I GHT AT TRAFFIC LIGHTS AT MERRIVALE SHELL SERVI LE ROAD, EMAKANINI, N.P.B. AND THEN TURN RIGHT I IHWAY THEN TURN LEFT INTO MHLONGO ROAD AT ST	(ENKAMBINI), ICE STATION, T NTO MANDELA T. ANNE TRANS TILL PASS TRAI	ARD STREET, TURN RIGHT INTO R103 MAIN STREET AND THEN GREENFIELD, ESOKENI AND THEN PROCEED INTO ZEEDERBERG URN RIGHT INTO R617 BOSTON ROAD AND THEN PASS SATAN N HIGHWAY, TURN RIGHT INTO TAMBO ROAD, TURN LEFT INTO SITS TAXI RANK, TURN RIGHT INTO MANDELA HIGHWAY THEN NSITS TAXI RANK AT ANGLICAN CHURCH THEN PROCEED TO
	RANK AND EMH THEN TURN LEF STREET AND TH LEFT INTO GRE INTO MARE STF TURN INTO SOM	LANGENI THEN TURN RIGHT INTO (R617) BOSTON RO. TT INTO MORLING STREET, TURN RIGHT INTO SOMME IEN TURN LEFT INTO MAIN STREET PASS HALFWAY TO ENDALE SHOPPING CENTRE AND THEN RETURN ALOI REET, TURN RIGHT INTO KARKLOOF ROAD AND PROC IME STREET TAXI RANK.	AD AND THEN STREET TAXI OYOTA, MINI M NG MAIN STRE	ERATE ALONG MANDELA HIGHWAY TILL PASS MPOPHOMENI TAXI FOLLOW FORWARD ROUTE TILL CROSS UMNGENI BRIDGE AND RANK THEN PROCEED STRAIGHT CROSS HARVARD STREET, BELL IARKET, ROMAN CATHOLIC CHURCH, SUNFIELD AND THEN TURN ET TILL TURN LEFT INTO GUSH AVE AT MINI MARKET, TURN RIGHT D MAIN STREET AND TURN RIGHT INTO MORLING STREET AND
12.3		0051239 - HOWICK TO MOUNT WEST.		
	FROM BELL STF		T AND THEN C	PERATE AS PER FORWARD ROUTE BACK TO MOUNT WEST BP
	ARLINGTON SA LODGE, MULBE (R103) MAIN ST	WMILL, AND THEN PROCEED INTO (P165) CURRY POS RRY HILL GUEST HOUSE, FAIR FIELD TURN OFF, OLD I	T ROAD PASS HALLIWEL HOT	5) AND THEN PASS THE FOLLOWING LOCATIONS: GREEN FARM, BALGOWAN TURN OFF CURRY'S POST STORE, CURRY'S POST TEL, GROUNDCOVER, D369, D287 AND THEN TURN LEFT INTO LEFT INTO BELL STREET LEADING TO BELL STREET TAXI RANK
		CTION FROM PICKING UP AND SETTING DOWN ON FOI E ROUTE ONLY AT TAXI STOPS DESIGNATED BY THE N		ETURN JOURNEY, BUT PASSENGERS TO BE PICKED UP DROPPED
12.4	22068A22068T10	0051238 - HOWICK TO HILTON COLLEGE		
	ROUTE (2) TILL			, TURN RIGHT INTO (R103) MAIN STREET AND THEN OPERATE AS AND TURN LEFT INTO (M80) HILTON AVENUE PASS HILTON
	LEFT TO JOIN (N ZEERDERBERG	N3) FREEWAY (WEST BOUND) AND THE PROCEED TILL	HOWICK AND E TILL CROSS	E TILL TURN RIGHT INTO (R103) OLD HOWICK ROAD AND TURN UNDERBERG OFF RAMP AT THE STOP SIGN TURN RIGHT INTO UMNGENI BRIDGE AND TURN LEFT INTO MORLING STREET, TURN ITE OF (1.1) TO THE AFFECTED AREAS
12.5	22068A22068A00	0051242 - HOWICK TO DARGLE OLD POLICE STATION	:	
		STREET TAXI RANK PROCEED STRAIGHT CROSS BELL ROUTE BACK TO DARGLE OLD POLICE STATION (KAM		TURN LEFT INTO (R103) MAIN STREET AND THEN OPERATE AS
	ENTRANCE TO (AND THEN TURI AND TURN LEFT	(D666), FINCHLY NURSEY, SALGADES FARM, (D17), DA N RIGHT INTO (R103) PASS LIONS RIVER CATTLE SALE	RGLÈ SUPPLY E YARD, THOKA ALLET LINK, LE	RGLE ROAD AND THEN PASS THE FOLLOWING LOCATIONS: STORE, LIONS RIVER POLO GROUND, HEBRON HAVEN TURN OFF INS STORE, LIONS RIVER CEMENTERY, MANDELA MANUMENT MAC TIMBERS, SUNFIELD, ROMAN CATHOLIC CHURCH, MINI OCEED TO SOMME TAXI RANK.

		transport		GAZETTE	
4		Department:		LGKZNG34-2023-NOV	
-		Transport Province of KwaZulu-Natal		REGION: ALL	
1)	Application Nur	nber: APP0164763	2)	Gazette Number: LGKZNG34-2023-NOV	
3)	Applicant: TC N		4)	Applicant Address:	
,	ID NO. 65040453		-,	C 1058 NEWTOWN INANDA	
				4309	
5)	ID NO. NOT APP	e Holder: NOT APPLICABLE [•] LICABLE	6)	Existing Licence Holder Address: NOT APPLICABLE	
7)	Type of applicat	tion: NEW OPERATING LICENCE	8)	Operating Licence Number: 1268720	
9)	Vehicle Type: M		10)	1 X 9-16 (SEATED) + 0 (STANDING)	
11)	Region: GREAT				
12.1		0054209 - UMDLOTI TO DURBAN			
	FROM APPROVED RANK ON M27 (PREVIOUSLY ROAD 96) AT CALTEX GARAGE, M27 TO AN ON-RAMP M4 SOUTH, LEFT M4 SOUTH UMHLANGA ROCKS DRIVE, LIGHTHOUSE ROAD, LEFT TANNAGER WAY, LAGOON DRIVE, LIGHTHOUSE ROAD ON-RAMP M4 SOUTH TO DURBAN, RIGHT ORDINANCE ROAD, BECOMING LEOPOLD STREET, RIGHT WARWICK AVENUE, RIGHT ALICE STREET, RIGHT GREY STREET, PRINCE EDWARD STREET TAXI RANK AND RETURN, LEFT FIELD STREET, RIGHT OLD FORT ROAD, LEFT M4, HENCE ALONG THE SAMI WAY IN THE REVERSE DIRECTION.				
12.2	2206LS2206LS00	0054210 - WATERLOO TO DURBAN			
	TO ROAD M27, M		STREET, RIGHT II	DAD, STIFANOT ROAD 20214, PYTHON ROAD, WOODPECKER ROAD NTO ORDINANCE ROAD, INTO LEOPOLD STREET, RIGHT INTO AXI RANK.	
		MON ROAD 2028, CROCODILE ROAD, PLUM STREI		LOVISA ROAD, ROAD 20214, STIFANOT ROAD, ROAD 20114, LILLY TO M4 OFF – RAMP SOUTH ALONG M4 TO $\ -$	
	UMHLANGA ROO ROAD M4 SOUT		BECOMING LIGHTH	OUSE ROAD, TANNAGER WAY, LAGOON DRIVE, LIGHTHOUSE	
	SECOND ALTER	NATIVE.			
	AVENUE, RIGHT	LINK ROAD, RIGHT RODGE ROAD TO M4 ON-RAM	P ALONG M4 INTO	JE, AND TURN AROUND AT THE TAXI RANK ON ARMSTRONG STANGER STREET, RIGHT ORDINANCE ROAD, INTO LEOPOLD ET, LEFT INTO PRINCE ALFRED STREET TAXI RANK.	
	RETURN ROUTE	<u>.</u>			
		EDWARD STREET, LEFT INTO FIELD STREET, RIGH ERNATIVES SET OUT ABOVE IN REVERSE.	IT INTO OLD FORT	ROAD, LEFT INTO STANGER STREET INTO M4 AND PROCEED	
12.3	2206LS2206LS00	0054211 - WATERLOO TO VERULAM			
	ROAD TO M27 A (B). FROM APPF	LONG M27 TO THE TAXI RANK IN IRELAND STREE	T AND RETURN AL OAD, TO ROAD 20	250, ROAD 2026, LOVISA ROAD, 2028, CROCODILE ROAD, PLUM	
	FIRST ALTERNA	TIVE			
		HE ROUTES AS SET OUT IN PARAGRAPHS (A) ANI RELAND STREET TAXI RANK AND RETURN ALONG		TO LOTUS ROAD, TEMPLE VALLEY, GARLAND STREET, MOSS E.	
	SECOND ALTER				
12.4		ANK PROCEED TO SOUTH RIDGE, WATERLOO MF 2054212 - WATERLOO TO PHOENIX PLAZA	A WAYBRIDGE, M	27 IO WATERLOO.	
	(A) FROM AN AF ROAD TO M27 T	PROVED TAXI RANK IN CROCODILE ROAD, BAT R	OAD, WOODPECKI PHOENIX HIGHWA	ER ROAD, STIFANAT ROAD 20214, PYTHON ROAD, WOODPECKER Y, PROCEED ALONG PHOENIX HIGHWAY TO PHOENIX PLAZA TAXI	
	(B) FROM APPR 20113, LEMON F	OVED TAXI RANK IN MDENI ROAD, CROCODILE RO	M27 TO M4 ON RA	6, LOVISA ROAD 20214, STIFANAT ROAD, ROAD 20114, LILLY ROAD MP SOUTH TO R79, OTTAWA R102 TO PHOENIX HIGHWAY, TE.	
12.5		0054213 - PIESANG TO KWAMASHU STATION			
		ROAD 108466 (NEW ROAD) LEFT INTO ITHENDEL		LA ROAD, LEFT INTO SIBISI ROAD, RIGHT BHEJANE ROAD, RIGHT	
12.6		0054214 - PIESANG TO DURBAN			
		AD 108466 (NEW ROAD) LEFT DALMENY ROAD, LE JAY TAXI RANK, RIGHT INTO FIELD STREET, LEFT		ESS ROAD BECOMING ROAD 102 UMNGENI ROAD, SOLDIERS WAY REET TO CENTENARY ROAD RANK.	
	OFF RAMP WITH	I INANDA RÒAD, LEFT M21 INANDA ROAD THROUC	GH SPRINGFIELD F	CESS ROAD RIGHT BECOMING R102, M25, RIGHT ALONG N2 TO N2 PARK, RIGHT NORTH COAST ROAD, BECOMING UMNGENI ROAD, D PICKING UP OF PASSENGERS ALONG UMNGENI ROAD).	
	OFF RAMPWITH	I M21 AND UMNGENI LEFT M19, INTO UMNGENI M1 LEFT INTO LEOPOLD STREET, WARWICK AVENUE	9 CONNAUGHT BF	ESS ROAD BECOMING ROAD 102 M25, RIGHT N2 ALONG N2 TO ITS RIDGE, UMNGENI ROAD SOLDIERS WAY TAXI RANK, RIGHT INTO ROAD TAXI RANK.(NO PICKING UP OF PASSENGERS ALONG	



GAZETTE LGKZNG34-2023-NOV REGION: ALL

12.7 2206LS2206LS00054216 - CHARTER SERVICE

FROM PIESANG TAXI RANK TO POINT WITHIN THE PROVINCE OF KZN ONLY NO PICKING UP OR SETTING DOWN OF PASSENGERS EN ROUTE.

		transport Department: Transport		GAZETTE LGKZNG34-2023-NOV REGION: ALL	
	AND AND A AND A AND A	Province of KwaZulu-Natal		REGION: ALL	
1)	Application Num	iber: APP0114384	2)	Gazette Number: LGKZNG34-2023-NOV	
3)	Applicant: S S Z ID NO. 59091657 Association: INT		4)	Applicant Address: P.O BOX 722 DANNHAUSER	
5)	Existing Licence ID NO. NOT APP	• Holder: NOT APPLICABLE LICABLE	6)	3080 Existing Licence Holder Address: NOT APPLICABLE	
7)	Type of applicat	ion: ADD AUTHORISATIONS/ROUTES	8)	Operating Licence Number: LGKZN0103001053	
9)	Vehicle Type: M	NIBUS	10)	1 X 14 (SEATED) + 0 (STANDING)	
11)	Region: AMAJUE	3A			
12.1	KZPRERC2942707 - DANNHAUSER TO HILLTOP FROM DANNHAUSER TAXI RANK TURN RIGHT INTO MAIN STREET, PROCEED STRAIGHT AND PASS SHELL GARAGE THEN TURN RIGHT INTO R621 PROCEED STRAIGHT AND THEN TURN LEFT INTO P38, TURN RIGHT TO D280 PROCEED STRAIGHT PASS SKHALENI TARVEN ON THE RIGHT, ZIZAMELE TARVEN ON THE LEFT, TURN LEFT BEFORE THE CLINIC AND PHATHAKAHLE HIGH SCHOOL TO L1565 A GRAVEL ROAD, PROCEED STRAIGHT PASS PHUMUZA TUCKSHOP AND DRIVE ALONG L1565, PASS EGUDINI LOCATION MALUME TARVEN AND CROSS 1427 UP TO HILLTOP. RETURN ROUTE TURN LEFT TO P38 PASS MHAYISE PROPERTIES ON THE LEFT, TURN RIGHT TO R621 THEN TURN LEFT TO MAIN STREET AND PROCEED STRAIGHT AND TAKE LEFT TO DANNHAUSER TAXI RANK. THERE ARE PICK UP AND DROP OFFS ALONG THE ROUTE.				
12.2	KZPRERC2942756 - DANNHAUSER TO SKOPIJ ALLEN FROM DANNHAUSER TAXI RANK TURN RIGHT INTO MAIN STREET, PROCEED STRAIGHT AND TURN RIGHT INTO R621, TURN LEFT TO P35/2 PROCEED STRAIGHT UNDER THE TRAIN TUNNEL, TURN LEFT TO L1433, PROCEED STRAIGHT AND TURN RIGHT AND PASS DANNHAUSER COMMUNITY HALL (SKOPIJ ALLEN HALL). CROSS A SMALL RIVER AND CONTINUE STRAIGHT, PASS BOMIKAZI CRECHE ON THE RIGHT NEXT TO MANDLAMASHA COMBINED SCHOOL, TURN LEFT P35/2, PASS KWABOSS ON THE LEFT AND CONTINUE STRAIGHT, TURN RIGHT TO GADNIS COMBINED SCHOOL THEN MAKE A U-TURN AND RETURN TO DANNHAUSER TAXI RANK. THERE ARE PICK UP AND DROP OFF ALONG THE ROTE.				
12.3	KZPRERC2942805 - DANNHAUSER TO EMAFUSINI FROM DANNHAUSER TAXI RANK TURN LEFT TO MAIN STREET PROCEED STRAIGHT AND TURN LEFT TO HARRY BHOWANI DRIVE PASS EMAFUSINI COMMUNITY HALL (SCHEMING HALL) PROCEED STRAIGHT AND CROSS RAILWAY PROCEED STRAIGHT, MAKE A U-TURN BY MOSQUE / MOSLIM CHURCH THEN BACK TO DANNHAUSER TAXI RANK THERE ARE PICK UPS AND DROP OFFS ALONG THE ROUTE.				
12.4	KZPRERC2942854 - DANNHAUSER TO DURNACOL FROM DANNHAUSER TAXI RANK TURN LEFT TO MAIN STREET, PROCEED STRAIGHT PASS DANHAUSER SECONDARY SCHOOL ON THE LEFT, PROCEED STRAIGHT PASS DANNHAUSER CHC ON THE RIGHT THEN TURN LEFT TO JACARANDA STREET PROCEED STRAIGHT, PASS DURNACOL POST OFFICE SLIDE RIGHT TO DNC SENIOR SCHOOL AND MAKE A U-TURN BACK TO DANNHAUSER TAXI RANK. THERE ARE PICK UPS AND DROP OFFS ALONG THE ROUTE.				
12.5	KZPRERC2942903 - DANNHAUSER TO KWAMENTSHISI FROM DANNHAUSER TAXI RANK TURN LEFT INTO MAIN STREET, PROCEED STRAIGHT PASS DANHAUSER SECONDARY SCHOOL ON THE LEFT, PROCEED STRAIGHT PASS DANNHAUSER CHC PROCEED STRAIGHT, TURN LEFT TO N11 TOWARDS LADYSMITH, PROCEED STRAIGHT AND PASS A VANDALISED MOTEL ON THE LEFT PROCEED STRAIGHT, TURN RIGHT TO NKUNZI PIGGERY AND MAKE A U-TURN BACK TO DANNHAUSER TAXI RANK. THERE ARE PICK UPS AND DROP OFFS ALONG THE ROUTE.				
12.6	KZPRERC2942952 - DANNHAUSER TAXI RANK TO NORMANDIEN FROM TAXI RANK TURN LEFT INTO MAIN STREET, PROCEED STRAIGHT PASS DANHAUSER SECONDARY SCHOOL ON THE LEFT, PROCEED STRAIGHT PASS DANNHAUSER CHC PROCEED STRAIGHT, TURN LEFT TO NIT TOWARDS LADYSMITH, TURN RIGHT TO P205/2, PASS KALABAS FARM AND CROSS KALABAS RIVER AND PROCEED STRAIGHT, PASS MANZAMNYAMA RIVER, PROCEED STRAIGHT AND MAKE A U-TURN AT HLONYANE STORE AND BACK TO THE RANK. THERE ARE PICK UPS AND DROP OFFS ALONG THE ROUTE.				

		transport Department: Transport Province of KwaZulu-Natal		GAZETTE LGKZNG34-2023-NOV REGION: ALL
1)	Application Nun	nber: APP0165324	2)	Gazette Number: LGKZNG34-2023-NOV
3)	Applicant: JP KI ID NO. 72032555 Association: NC	533088	4)	Applicant Address: 288 JILO ROAD BUFFERSPRUIT WESTGATE 3201
5)	Existing Licence ID NO. NOT APP	e Holder: NOT APPLICABLE PLICABLE	6)	Existing Licence Holder Address: NOT APPLICABLE
7)	Type of applicat	ion: NEW OPERATING LICENCE	8)	Operating Licence Number: NOTAVAILABLE
9)	Vehicle Type: M	ETERED TAXI	10)	1 X 0-8 (SEATED) + 0 (STANDING)
11)	Region: UMGUN	IGUNDLOVU		
12.1	KZPRERC2948538 - FROM CHURCH STREET ADJACENT SHOPRITE IN PIETERMARITZBURG TO POINTS WITHIN THE RADIUS OF 50 (FIFTY) KILOMETERS THEREFROM AND RETURN.			

		transport Department: Transport Province of KwaZulu-Natal		GAZETTE LGKZNG34-2023-NOV REGION: ALL
1)	Application Num	nber: APP0165318	2)	Gazette Number: LGKZNG34-2023-NOV
3)	Applicant: BN Se ID NO. 62010455 Association: NC	537089	4)	Applicant Address: 861 KWAPATA LOCATION PIETERMARITZBURG 3201
5)	Existing Licence ID NO. NOT APP	• Holder: NOT APPLICABLE ·LICABLE	6)	Existing Licence Holder Address: NOT APPLICABLE
7)	Type of applicat	ion: NEW OPERATING LICENCE	8)	Operating Licence Number: NOTAVAILABLE
9)	Vehicle Type: M	ETERED TAXI	10)	1 X 0-8 (SEATED) + 0 (STANDING)
11)	Region: UMGUN	IGUNDLOVU		
12.1	KZPRERC2946284 - FROM GREATER EDENDALE MALL IN PIETERMARITZBURG TO A RADIUS OF 50 (FIFTY) KILOMETERS DIRECT AND RETURN.			

		transport Department: Transport Province of KwaZulu-Natal		GAZETTE LGKZNG34-2023-NOV REGION: ALL	
1)	Application Nun	nber: APP0164895	2)	Gazette Number: LGKZNG34-2023-NOV	
3)	Applicant: D NT: ID NO. 72121103 Association: MA		4)	Applicant Address: P O BOX 1118 ULUNDI 3838	
5)	Existing Licence ID NO. 69081956	e Holder: BN NTSHANGASE 304085	6)	Existing Licence Holder Address: P O BOX 1118 ULUNDI 3838	
7)	Type of applicat LICENCE	ion: DECEASED TRANSFER AND NEW OPERATING	8)	Operating Licence Number: LGKZN0803001300	
9)	Vehicle Type: M	INIBUS	10)	1 X 15 (SEATED) + 0 (STANDING)	
11)	Region: ZULULA	AND			
12.1	2206YH21004R10	0051909 - ULUNDI TO DURBAN			
	STRAIGHT INTO TURN RIGHT INT ARGYLE STREE	N3. PROCEED ALONG N3 UNTIL DURBAN, TURN LEFT INTO TO OSBORNE TAXI RANK (DURBAN STATION) OFF-LOAD AND	ALICE S D LOAD, NTO N2	ROCEED LEFT ALONG R66 UNTIL JOINING DOKODWENI RAM PLAZA TREET AND OFF-LOAD, TURN RIGHT UMNGENI ROAD (R102) AND PROCEED WITH STAMFORT HILL ROAD AND TURN RIGHT INTO NORTH OR PROCEED WITH M4 NORTH AND JOIN N2 NORTH AT E.	
12.2	2206YH2207XJ10	0051905 - ULUNDI TO EMPANGENI			
	FROM ULUNDI PLAZA TAXI RANK JOIN PRINCESS MAGOGO ROAD AND PROCEED TO KIND DINIZULU HIGHWAY (R66) AND JOIN R34 AND TURN INTO BIYELA STREET TO OK TAXI RANK, OFFLOADING AND LOADING , REJOIN R34 TO MAXWELL OLD TAXI RANK LOAD AND OFF-LOAD. RETURN TO ULUNDI PLAZA TAXI RANK USING THE SAME ROUTE.				
12.3	2206YH2206Y410	2206YH2206Y410051906 - ULUNDI TO MELMOTH			
	MELMOTH, TURI	N LEFT INTO VICTORIA STREET INTO MELMOTH TAXI RANK.	CEED TO RETUR	O KIND DINIZULU HIGHWAY (R66) AND JOIN R34, TURN LEFT TO N TO ULUNDI PLAZA TAXI RANK USING THE SAME ROUTE.	
12.4	2206YH2207J510	2206YH2207J510051907 - ULUNDI TO VRYHEID			
	FROM ULUNDI PLAZA TAXI RANK JOIN PRINCESS MAGOGO ROAD AND PROCEED TO KIND DINIZULU HIGHWAY (R66). TURN LEFT INTO R34 AND PROCEED ALONG THE ROAD INTO VRYHEID AND JOIN CHURCH STREET INTO VRYHEID PLAZA TAXI RANK, OFF-LOAD AND LOAD. PROCEED TO STRETCH CRESCENT STREET DIRECT TO THE RAILWAY STATION TAXI RANK. RETURN TO ULUNDI PLAZA TAXI RANK USING THE SAME ROUTE.				
12.5	2206YH22076I10051908 - ULUNDI TO NONGOMA				
	FROM ULUNDI PLAZA TAXI RANK JOIN PRINCESS MAGOGO ROAD AND PROCEED TO KIND DINIZULU HIGHWAY, TURN RIGHT INTO R66 AND PROCEED TO NONGOMA, OFF-LOAD AND LOAD. RETURN TO ULUNDI PLAZA TAXI RANK USING THE SAME ROUTE.				
12.6	2206YH2209QU1	0051910 - ULUNDI TO MANDINI			
	FROM ULUNDI PLAZA TAXI RANK JOIN PRINCESS MAGOGO ROAD AND JOIN R66, PROCEED UNTIL JOINING R102 AND TURN RIGHT PASSING GINGINDLOVU, TURN RIGHT INTO MANDINI ROAD AND PROCEED TO MANDINI PLAZA TAXI RANK. RETURN TO ULUNDI PLAZA TAXI RANK USING THE SAME ROUTE.				
12.7	2206YH11008Z10	0051912 - ULUNDI TO JOHANNESBURG			
	FROM ULUNDI PLAZA TAXI RANK JOIN PRINCESS MAGOGO ROAD AND JOIN R66 SOUTH, PROCEED AND JOIN R34 NORTH, JOIN N11 NORTH TO R23 PASSING VOLKRUST AND JOIN N3 NORTH AND TURN LEFT INTO VOSLOORUS TAXI RANK, OFFLOAD AND REJOIN N3 NORTH. JOIN M1 NORTH INTO M2 EAST TURNING INTO RISSIK STREET PROCEED AND TURN RIGHT INTO DEVILLIERS STREET AND TURN LEFT INTO WANDERERS STREET, PARK CITY TAXI RANK, OFF-LOAD AND LOAD. RETURN TO ULUNDI PLAZA TAXI RANK USING THE SAME ROUTE.				
12.8	2206YH2207EP10	0051913 - ULUNDI TO NKANDLA			
		LAZA TAXI RANK JOIN PRINCESS MAGOGO ROAD AND JOIN KANDLA TAXI RANK, OFF-LOAD AND LOAD. RETURN TO ULL		UTH AND JOIN R68 NORTH. TURN LEFT INTO NKANDLA ROAD AND IZA TAXI RANK USING THE SAME ROUTE.	
12.9	2206YH2206YH0	0051915 - ULUNDI TO NQUTHU VIA BABANANGO			
	FROM ULUNDI PLAZA TAXI RANK JOIN PRINCESS MAGOGO ROAD AND JOIN R66 SOUTH AND JOIN R68 TO BABANANGO, OFF-LOAD AT BABANANGO TAXI RANK. PROCEED ALONG R68 TO NQUTHU TAXI RANK, OFF-LOAD AND LOAD. RETURN BACK TO ULUNDI PLAZA TAXI RANK USING THE SAME ROUTE.				

		transport Department: Transport Province of KwaZulu-Natal		GAZETTE LGKZNG34-2023-NOV REGION: ALL	
1)	Application Num	nber: APP0114390	2)	Gazette Number: LGKZNG34-2023-NOV	
3)	Applicant: SP K ID NO. 65043053 Association: IN		4)	Applicant Address: P O BOX 329 DANNHAUSER 3080	
5)	Existing Licence ID NO. NOT APP	e Holder: NOT APPLICABLE PLICABLE	6)	Existing Licence Holder Address: NOT APPLICABLE	
7)	Type of applicat	ion: ADD AUTHORISATIONS/ROUTES	8)	Operating Licence Number: LGKZN0103000027	
9)	Vehicle Type: M	INIBUS	10)	1 X 13 (SEATED) + 0 (STANDING)	
11)	Region: AMAJU	BA			
12.1	1 KZPRERC2942707 - DANNHAUSER TO HILLTOP FROM DANNHAUSER TAXI RANK TURN RIGHT INTO MAIN STREET, PROCEED STRAIGHT AND PASS SHELL GARAGE THEN TURN RIGHT INTO R621 PROCEED STRAIGHT AND THEN TURN LEFT INTO P38, TURN RIGHT TO D280 PROCEED STRAIGHT PASS SKHALENI TARVEN ON THE RIGHT, ZIZAMELE TARVEN ON THE LEFT, TURN LEFT BEFORE THE CLINIC AND PHATHAKAHLE HIGH SCHOOL TO L1565 A GRAVEL ROAD, PROCEED STRAIGHT PASS PHUMUZA TUCKSHOP AND DRIVE ALONG L1565, PASS EGUDINI LOCATION MALUME TARVEN AND CROSS 1427 UP TO HILLTOP. RETURN ROUTE TURN LEFT TO P38 PASS MHAYISE PROPERTIES ON THE LEFT, TURN RIGHT TO R621 THEN TURN LEFT TO MAIN STREET AND PROCEED STRAIGHT AND TAKE LEFT TO DANNHAUSER TAXI RANK. THERE ARE PICK UP AND DROP OFFS ALONG THE ROUTE.				
12.2	KZPRERC2942756 - DANNHAUSER TO SKOPIJ ALLEN FROM DANNHAUSER TAXI RANK TURN RIGHT INTO MAIN STREET, PROCEED STRAIGHT AND TURN RIGHT INTO R621, TURN LEFT TO P35/2 PROCEED STRAIGHT UNDER THE TRAIN TUNNEL, TURN LEFT TO L1433, PROCEED STRAIGHT AND TURN RIGHT AND PASS DANNHAUSER COMMUNITY HALL (SKOPIJ ALLEN HALL). CROSS A SMALL RIVER AND CONTINUE STRAIGHT, PASS BOMIKAZI CRECHE ON THE RIGHT NEXT TO MANDLAMASHA COMBINED SCHOOL, TURN LEFT P35/2, PASS KWABOSS ON THE LEFT AND CONTINUE STRAIGHT, TURN RIGHT TO GADNIS COMBINED SCHOOL THEN MAKE A U-TURN AND RETURN TO DANNHAUSER TAXI RANK. THERE ARE PICK UP AND DROP OFF ALONG THE ROUTE.				
12.3	KZPRERC2942805 - DANNHAUSER TO EMAFUSINI FROM DANNHAUSER TAXI RANK TURN LEFT TO MAIN STREET PROCEED STRAIGHT AND TURN LEFT TO HARRY BHOWANI DRIVE PASS EMAFUSINI COMMUNITY HALL (SCHEMING HALL) PROCEED STRAIGHT AND CROSS RAILWAY PROCEED STRAIGHT, MAKE A U-TURN BY MOSQUE / MOSLIM CHURCH THEN BACK TO DANNHAUSER TAXI RANK THERE ARE PICK UPS AND DROP OFFS ALONG THE ROUTE.				
12.4	KZPRERC2942854 - DANNHAUSER TO DURNACOL FROM DANNHAUSER TAXI RANK TURN LEFT TO MAIN STREET, PROCEED STRAIGHT PASS DANHAUSER SECONDARY SCHOOL ON THE LEFT, PROCEED STRAIGHT PASS DANNHAUSER CHC ON THE RIGHT THEN TURN LEFT TO JACARANDA STREET PROCEED STRAIGHT, PASS DURNACOL POST OFFICE SLIDE RIGHT TO DNC SENIOR SCHOOL AND MAKE A U-TURN BACK TO DANNHAUSER TAXI RANK. THERE ARE PICK UPS AND DROP OFFS ALONG THE ROUTE.				
12.5	KZPRERC2942903 - DANNHAUSER TO KWAMENTSHISI FROM DANNHAUSER TAXI RANK TURN LEFT INTO MAIN STREET, PROCEED STRAIGHT PASS DANHAUSER SECONDARY SCHOOL ON THE LEFT, PROCEED STRAIGHT PASS DANNHAUSER CHC PROCEED STRAIGHT, TURN LEFT TO N11 TOWARDS LADYSMITH, PROCEED STRAIGHT AND PASS A VANDALISED MOTEL ON THE LEFT PROCEED STRAIGHT, TURN RIGHT TO NKUNZI PIGGERY AND MAKE A U-TURN BACK TO DANNHAUSER TAXI RANK. THERE ARE PICK UPS AND DROP OFFS ALONG THE ROUTE.				
12.6	KZPRERC2942952 - DANNHAUSER TAXI RANK TO NORMANDIEN FROM TAXI RANK TURN LEFT INTO MAIN STREET, PROCEED STRAIGHT PASS DANHAUSER SECONDARY SCHOOL ON THE LEFT, PROCEED STRAIGHT PASS DANNHAUSER CHC PROCEED STRAIGHT, TURN LEFT TO N11 TOWARDS LADYSMITH, TURN RIGHT TO P205/2, PASS KALABAS FARM AND CROSS KALABAS RIVER AND PROCEED STRAIGHT, PASS MANZAMNYAMA RIVER, PROCEED STRAIGHT AND MAKE A U-TURN AT HLONYANE STORE AND BACK TO THE RANK. THERE ARE PICK UPS AND DROP OFFS ALONG THE ROUTE.				

	transport Department: Transport Province of KwaZulu-Natal		GAZETTE LGKZNG34-2023-NOV REGION: ALL		
1)	Application Number: APP0129782	2)	Gazette Number: LGKZNG34-2023-NOV		
3)	Applicant: MDLETSHE ZS ID NO. 8402026412080 Association: MASIBAMBISANE TAXI OWNERS ASSOCIATION	4)	Applicant Address: PO BOX 54 MKUZE 3965		
5)	Existing Licence Holder: NOT APPLICABLE ID NO. NOT APPLICABLE	6)	Existing Licence Holder Address: NOT APPLICABLE		
7)	Type of application: NEW OPERATING LICENCE	8)	Operating Licence Number: LGKZN0603000268		
9)	Vehicle Type: MINIBUS	10)	1 X 14 (SEATED) + 0 (STANDING)		
11)	Region: UMKHANYAKUDE				
12.1	22077Z22077Z00050646 - MKUZE TO GUNJINI				
	FROM MKUZE TAXI RANK TO GUJINI MKUZE P2-8 TURN RIGHT P236 TU	RN RIGHT A1	138 GUJINI AND RETURN PICK AND DROP ON THE SAME ROUTES		
12.2	22077Z22077Z00050649 - MKUZE TO MHLEKAZI				
12.3	FROM MKUZE TAXI RANK TO MHLEKAZI MKUZE P-2-8 TURN LEFT D1883 22077Z22077Z00050651 - MKUZE TO VELAKUKHANYA	I TO MHLEKA	AZE AND RETURN BACK TO THE SAME ROUTES PICK AND DROP		
	FROM MKUZE TAXI RANK TO VELAKUKHANYA MKUZEN2 TURN LEFT D VELUKUKHANYA AND RETURN PICK AND DROP ON THE SAME ROUTES	464 TURN RI 3	GHT P2-8 TURN LEFT A1160 TURN RIGHT A1153 TO		
12.4	22077Z22077Z00050652 - MKUZE TO TSHANENI				
	FROM MKUZE TAXI RANK TO TSHANENI P2-8 TURN LEFT A 1158 TSHAN	IENI RETURN	BACK PICK AND DROP ON THE SAME ROUTES.		
12.5	22077Z22077Z00050653 - MKUZE TO MAVELA				
	FROM MKUZE TAXI RANK TO MAVELA STORE P2-8 TURN RIGHT P 236 SAME ROUTES.	TURN LEFT D	D1823 TO MAVEL AAND RETURN BACK PICK AND DROP ON THE		
12.6	22077Z22077Z00050656 - MKUZE TO PONGOLA				
	FROM MKUZE TAXI RANK TO PONGOLA MKUZE N2 TO PONGOLA TOWN	AND RETUR	RN BACK PICK ON THE SAME ROUTES.		
12.7	22077Z22077Z00050662 - MKUZE TO EKUHLEHLENI FROM MKUZE TAXI RANK TO EKUHLEHLENI MKUZE N2 TURN RIGHT P522 BHAMBANANA TURN LEFT P443 TO D 1841 TURN LEFT TO D1911				
12.8	EKUHLEHLENI CLINIC AND PICK AND DROP ON THE SAME ROUTES. 22077Z22077Z00050663 - MKUZE TO MANYISENI				
12.0	FROM MKUZE TO MANYISENI CLINIC MKUZE N2 TURN RIGHT BHAMBAN SAME ROUTES PICK AND DROP	NANA TURN L	LEFT P443 TO D1841 TO MANYISENI CLINIC AND RETURN TO THE		
12.9	22077Z22079O00050664 - MKUZE TO INGWAVUMA				
	FROM MKUZE TAXI RANK TO INGWAVUMA MKUZE N2 TURN RIGHT P52 DROP ON THE SAME ROUTES .MKUZE TO INGWAVUMA MKUZE N2 RIGI ON THE SAME ROUTES.	2 Bhamanan HT P5232 Tui	NA TURN LEFT P443 TO INGWAVUMA AND RETURN BACK PICK AND RN LEFT D850 P443 TO INGWAVUMA AND RETURN PICK AND DROP		
12.10	22077Z22079O00050665 - MKUZE TO INGWAVUMA				
	FROM MKUZE TAXI RANK TO INGWAVUMA MKUZE N2 TURN RIGHT P52 DROP ON THE SAME ROUTES.	2 TURN LEFT	D 850 TURN LEFT D1837 TO INGWAVUMA AND RETURN PICK AND		
12.11	22077Z22077Z00050666 - MKUZE TO NDUMO FROM MKUZE TAXI RANK TO NDUMO TOWN MKUZE N2 RIGHT P522 BH TO THE SAME ROUTES PICK AND DROP.	AMBANANA ⁻	TURN RIGHT P443 TURN LRFT P435 TO NDUMO AND RETURN BACK		
12.12	22077Z22077Z00050667 - MKUZE TO HLUHLUWE				
	FROM MKUZE TAXI RANK TO HLUHLUWE MKUZE N2 TURN LEFT TO HLUROUTES.		D RETURN PICK AND DROP TO MKUZE TAXI RANK AND SAME		
12.13	22077Z22077Z00050668 - MKUZE TO MTUBATUBA FROM MKUZE TAXI RANK TO MTUBATUBA MKUZE TAXI RANK EAGLE TO N2 TURN R102 TO MTUBATUBA AND RETURN PICK AND DROP TO MKUZE TAXI RANK AND SAME ROUTES.				
12.14	2100DX2100DX00050601 - MKUZE TO MBAZWANE				
	FROM MKUZE TAXI RANK INTO P2-8 TURN RIGHT P236 TURN RIGHT P444 TURN RIGHT TO P444 TO MBAZWANE AND RETURN BACK PICK AND DROP ON THE SAME ROUTES.				
12.15	22077Z22077Z00050620 - MKUZE TO MSELENI FROM MKUZE TAXI RANK TO MSELENI MKUZE P2-8 TURN RIGHT P236, THE SAME ROUTES.	FURN RIGHT	P444 TO MSELENI D 1885 AND RETURN BACK PICK AND DROP ON		
12.16	22077Z22077Z00050622 - MKUZE TO KWAJOBE				
12.17	FROM MKUZE TAXI RANK INTO P2-8 TURN RIGHT P236 TURN RIGHT P444 TURN RIGHT D820 TO KWAJOBE AND RETURN BACK AND DROP. 22077Z22007Z200050658 - FROM MKUZE TAXI RANK TO KWASIKHEMELE MKUZE N2 TURN RIGHT P522 TURN RIGHT P449 LEFT D9 TURN D1834 AND GO STRAIGHT TO KWASIKHEMELELE AND TURN PICK AND DROP TO MKUZE TAXI RANK SAME ROUTES.				
12.18	22077Z22077Z00050669 - MKUZE TO EMPANGENI				
	FROM MKUZE TAXI RANK TO EMPANGENI MKUZE TAXI RANK EAGLE TO N2 R34 EMPANGENI STATION AND EMPANGENI TO NKWALINI P393 RETURN PICK AND DROP TO MKUZE TAXI RANK AND SAME ROUTES.				



transport

Department: Transport Province of KwaZulu-Natal

GAZETTE LGKZNG34-2023-NOV

REGION: ALL

22077Z22077Z00050670 - MKUZE TO KWANGWANASE 12.19 FROM MKUZE TAXI RANK TO KWANGWANASE, MKUZE N2 TURN RIGHT P522 BHAMBANANA TURN RIGHT TO KWANGWANASE AND RETURN BACK PICK AND DROP ON THE ROUTES. 12.20 22077Z22077Z00050671 - MKUZE TO JOZINI FROM MKUZE TAXI RANK TO JOZINI MKUZE P2-8 TURN RIGHT P236 TURN LEFT P449 TURN LEFT P522 TO JOZINI TOWN RETURN BACK PICK AND DROP ON THE SAME ROUTES 12.21 2100DX2206YH10129557 - MKUZE TO MANGQUNGUBEZANA FROM MKUZE TAXI RANK TO MANGQUNGUBEZANA TURN LEFT KLEBE ROAD EAGLE AVE TURN LEFT TO KINGFISHER ROAD TURN LEFT TO P/8 TURN LEFT TO D 1887 PICK AND DROP AND RETURN TO THE SAME ROUTE 2100DX2100DX00140232 - MKUZE TO MANABA 12.22 FROM MKUZE TAXI RANK, TURN LEFT KLEBE ROAD, TURN RIGHT EAGLE AVE, TURN LEFT KINGFISHER, TURN LEFT P2-8 TURN TO P236, TURN RIGHT TO P444, TURN LEFT D1882, PICK AND DROP AND RETURN ON THE SAME ROUTE. 2100DX2100DX00140233 - MKUZE TO EMKHONJENI 12.23 FROM MKUZE TAXI RANK TO EMKHONJENI, TURN LEFT KLEBE ROAD, TURN RIGHT EAGLE AVE, TURN RIGHT KINGFISHER, TURN RIGHT N2, TURN RIGHT P522, TURN RIGHT P449, 7KM PICK AND DROP AND RETURN ON THE SAME ROUTE. 12.24 2100DX2100DX00140234 - MKUZE TO EKUKHANYENI FROM MKUZE TAXI RANK, TURN LEFT KLEBE ROAD, TURN RIGHT EAGLE AVE, TURN RIGHT KINGFISHER, TURN RIGHT N2 TURN RIGHT P522, TURN LEFT P443 TO BHAMBANANA, TURN RIGHT P443D1842, PICK AND DROP AND RETURN ON THE SAME ROUTE. 12.25 2100DX1205D010140236 - MKUZE TO GERMISTON FROM MKUZE TAXI RANK, TURN LEFT KLEBE ROAD, TURN RIGHT EAGLE AVE, TURN RIGHT KINGFISHER, TURN RIGHT STRAIGHT TO PONGOLA, PIET RETIEF, ERMELO TURN RIGHT R23, TURN LEFT MURRAY STREET R29 TO BETHAL, TRICHARD, KINROSS, LEANDRA R51 PAUL KRUGER, HOUFWEG TURN LEFT TO VOORTREKKER, TO BENONI RANK TURN LEFT TO R21, OR R17 TO GERMISTON TAXI RANK AND RETURN ON THE SAME. 12.26 2100DX2100DX00140237 - MKUZE TO NQUTSHIN MKUZE TAXI RANK TO NQUTSHINI TURN LEFT KLEBE, TURN RIGHT EAGLE AVE, TURN RIGHT KINGFISHER, TURN LEFT N2 TURN, R22 TURN RIGHT D675, PICK AND DROP AND RETURN ON THE SAME ROUTE 2100DX2100M110140238 - MKUZE TO VRYHEID FROM MKUZE TAXI RANK, TURN LEFT KLEBE ROAD, TURN EAGLE AVE, TURN RIGHT N2, TURN LEFT R69, TURN LEFT R66,TURN RIGHT TO TAXI RANK 12.27 AND RETURN ON THE SAME ROUTE 2100DX2100DX00140242 - MKUZE TO EKUHLEHLENI FROM MKUZE TAXI RANK TO EKUHLEHLENI MKUZE N2, TURN RIGHT P522, BHAMBANANA TURN P443 TO D1841 TURN LEFT TO D1911, EKUHLEHLENI 12.28 CLINIC AND PICK AND DROP OFF ON THE SAME ROUTES. 2100DX7100MF10129538 - MKUZE TO NONGOMA FROM MKUZE TAXI RANK TO NONGOMA TURN LEFT TO KLEBE ROAD TURN RIGHT TO EAGLE AVE TURN RIGHT TO KINGFISHER ROAD CROSS N2 R618 12.29 TURN RIGHT TO R66 TO NONGOMA PICK AND DROP AND RETURN TO THE SAME ROUTE. 2100DX11008Z10129551 - MKUZE TO ULUNDI 12.30 FROM MKUZE TAXI RANK TO ULUNDI TURN LEFT TO KLEBE ROAD, TURN RIGHT TO EAGLE AVE, TURN RIGHT TO KINGFISHER CROSS N2 TO R618 TURN RIGHT TO R66 TO ULUNDI, PICK AND DROP AND RETURN TO THE SAME ROUTE. 12.31 2100DX11008Z10129553 - MKUZE TO HLABISA FROM MKUZE TAXI RANK TO HLABISA TAXI RANK TURN LEFT KLEBE ROAD TURN RIGHT TO EAGLE AVE TURN RIGHT TO KINGFISHER ROAD TURN LEFT TO N2 TURN RIGHT TO P450 TURN LEFT TO P470 TURN LEFT TO P235/2 TURN RIGHT TO HLABISA TAXI RANK PICK AND DROP AND RETURN TO THE SAME ROUTE 12.32 2100DX21004B10129555 - MKUZE TO MASHAVANE FROM MKUZE TAXI RANK TO MASHAVANE TURN LEFT TO KLEBE ROAD TURN RIGHT TO EAGLE AVE TURN RIGHT TO KINGFISHER TURN RIGHT TO N2 TURN RIGHT TO P522 TURN LEFT TO P522 TURN LEFT TO P443 TURN RIGHT D 1842 PICK AND DROP AND RETURN TO THE SAME ROUTE. 2100DX61009S10129556 - MKUZE TO NDONSA 12.33 FROM MKUZE TAXI RANK TO NDONSA TURN LEFT TO KLEBE ROAD TURN RIGHT TO EAGLE AVE TURN RIGHT TO KINGFISHER ROAD TURN RIGHT TO N2 TURN RIGHT TO P522 TURN RIGHT TO P449 PICK AND DROP AND RETURN TO THE SAE ROUTE. 12.34 2100DX2100DX00140224 - MKUZE TO BIVA FROM MKUZE TAXI RANK TO BIVA TURN LEFT KLEBE ROAD TURN RIGHT EAGLE AVE TURN RIGHT KINGFISHER TURN RIGHT N2 TURN RIGHT P522 TURN P522 TURN P449 TURN LEFT D9 TURN RIGHT D21 STRAIGHT TO BIVA PICK & DROP AND RETURN ON THE SAME ROUTE 2100DX2100DX00140225 - MKUZE TO GOLELA 12.35 FROM MKUZE TAXI RANK TO GOLELA TURN LEFT KLEBE ROAD, TURN RIGHT TO EAGLE TURN AVE, TURN RIGHT TO KINGFISHER, TURN RIGHT N2, TURN RIGHT TO GOLELA PICK AND DROP OFF AND RETURN ON THE SAME ROUTE. 2100DX2100JU10140226 - MKUZE TO STANGER 12.36 FROM MKUZE TAXI RANK TO STANGER TURN LEFT KLEBE ROAD TURN RIGHT EAGLE AVE TURN RIGHT KINGFISHER TURN LEFT N2 TURN RIGHT R102 A EMPANGENI, MTUNZINI, GINGINDLOVU, MANDENI TO MANDENI TO STANGER TAXI RANK AND RETURN ON THE SAME ROUTE. 12 37 2100DX2100DX00140227 - MKUZE TO MABUYAKHULU FROM MKUZE TAXI RANK, TURN LEFT KLEBE ROAD, TURN RIGHT EAGLE AVE TURN, RIGHT KINGFISHER TURN RIGHT, N2 TURN RIGHT P522, TURN LEFT P443 TO MABUYAKHULU AND RETURN ON THE SAME ROUTE. 12.38 2100DX2100DX00140229 - MKUZE TO MABIBI FROM MKUZE TAXI RANK, TURN LEFT KLEBE ROAD TURN RIGHT EAGLE AVE, TURN LEFT KINGFISHER TO P2-8, TURN RIGHT TO P23 TURN RIGHT TO P444 TURN LEFT TO R22 TURN RIGHT TO D1850 TO MABIBI PICK AND DROP AND RETURN ON THE SAME ROUTE. 12.39 2100DX2100DX00140230 - MKUZE TO EBUHLENI E RODAL ROUGHOED WINDLE DE MINDLE DE DE LEUR LEBE ROAD TURN RIGHT EAGLEAVE TURN RIGHT KINGFISHER CROSS N2 TO R618 TURN LEFT D180 TURN RIGHT TOD240 TURN RIGHT D1812 PICK AND DROP AND RETURN ON THE SAME ROUTE.



transport

Department: Transport **Province of KwaZulu-Natal**

GAZETTE

LGKZNG34-2023-NOV

REGION: ALL

 12.40 2100DX5100KO10140231 - MKUZE TO THABAZIMBI FROM MKUZE TAXI RANK TAXI RANK, TURN LEFT KLEBE ROAD, TURN RIGHT EAGLE AVE, TURN RIGHT KINGFISHER, TURN RIGHT N2. JOIN N17 TURN RIGHT BETHAL R545 TURN LEFT N4 TURN RIGHT N1 TURN LEFT N4 TURNRIGHT R511 TURN R510 TURN RIGHT ELAND STREET, TURN LEFT TO VANDEEJJL, TURN RIGHT TO THABAZIMBI TAXI RANK AND RETURN ON THE SAME ROUTE FROM MKUZE TAXI TO PRETORIA TAXI RANK, TURN LEFT KLEBE ROAD, TURN RIGHT TO HABAZIMBI TAXI RANK AND RETURN ON THE SAME ROUTE FROM MKUZE TAXI TO PRETORIA TAXI RANK, TURN LEFT KLEBE ROAD, TURN RIGHT TURN RIGHT KINGFISHER, TURN RIGHT N2 JOIN N17 R545, TURN LEFT N4 JOIN M2 TURN RIGHT VENDEN STREET, TURN RIGHT TURN RIGHT IN PRETORIA TAXI RANK AND RETURN ON THE SAME ROUTE.
 12.41 22077Z1205GJ10054689 - MKHUZE TO CARLTONVILLE FROM MKUZE TURN LEFT KELBE ROAD TURN RIGHT EAGLE ROAD TO RIGHT TO KINGFISH ROADTURN RIGHT N2 STRAIGHT TO PONGOLA, PIET RETIEF ERMELO, TURN RIGHT EAGLE ROAD TO RIGHT TO KINGFISHER TURN RIGHT N2 STRAIGHT TO PONGOLA, PIET RETIEF ERMELO, TURN RIGHT EAGLE ROAD TO RIGHT TO KINGFISHER TURN RIGHT TO R21.
 12.42 22077Z1205GJ10054691 - MKUZE TO JOHANNESBURG FROM APPROVED TAXI RANK IN MKUZE TURN LEFT KLEBE ROAD TURN RIGHT EAGLE ROAD TURN RIGHT TO KINGFISHER TURN TO N2 STRAIGHT TO PONGOLA, PIET RETIEF, EMELO TURN RIGHT P23 TURN LEFT R21 TURN RIGHT EAGLE ROAD TURN RIGHT TO KINGFISHER TURN TO N2 STRAIGHT TO PONGOLA, PIET RETIEF, EMELO TURN RIGHT P23 TURN LEFT R21 TURN RIGHT FAIL TURN RIGHT MURRAY STREET R29 TO BETHAL, TURN LEFT TO BENONI R29 TURN LEFT TO VOORTREKKER STRAIGHT TO BENONI TAXI RANK TURN, TO PIANTATION STREET M2, TURN LEFT TO RENONI R29 TURN LEFT TO VOORTREKKER STRAIGHT TO BENONI TAXI RANK TURN, TO PIANTATION STREET M2, TURN LEFT TO RISSIK TURN RIGHT DIVILLERS TO PARK CITY IN JOHANNESBURG OR TURN LEFT JEOXLOVO, TURN LEFT TO WOLMARNE AND TURN LEFT HARRISION TO DEVILLERS TO PARK CITY IN JOHANNESBURG AND RETURN.

		transport Department: Transport Province of KwaZulu-Natal		GAZETTE LGKZNG34-2023-NOV REGION: ALL
1)	Application Num	nber: APP0164371	2)	Gazette Number: LGKZNG34-2023-NOV
3)	Applicant: SD ZI ID NO. 81032757 Association: MA		4)	Applicant Address: PO BOX 16 MAHLABATHINI 3865
5)	Existing Licence ID NO. 44060301	e Holder: E ZULU 51083	6)	Existing Licence Holder Address: P O BOX 16 MAHLABATHINI
				3865
7)	Type of applicat	ion: DECEASED TRANSFER	8)	Operating Licence Number: LGKZN0803000893
9)	Vehicle Type: M		10)	1 X 15 (SEATED) + 0 (STANDING)
11)	Region: ZULULA	ND		
12.1	2206YH2207XJ10051905 - ULUNDI TO EMPANGENI FROM ULUNDI PLAZA TAXI RANK JOIN PRINCESS MAGOGO ROAD AND PROCEED TO KIND DINIZULU HIGHWAY (R66) AND JOIN R34 AND TURN INTO BIYELA STREET TO OK TAXI RANK, OFFLOADING AND LOADING, REJOIN R34 TO MAXWELL OLD TAXI RANK LOAD AND OFF-LOAD. RETURN TO ULUNDI PLAZA TAXI RANK USING THE SAME ROUTE.			
12.2	2206YH2206Y410051906 - ULUNDI TO MELMOTH FROM ULUNDI PLAZA TAXI RANK JOIN PRINCESS MAGOGO ROAD AND PROCEED TO KIND DINIZULU HIGHWAY (R66) AND JOIN R34, TURN LEFT TO MELMOTH, TURN LEFT INTO VICTORIA STREET INTO MELMOTH TAXI RANK. RETURN TO ULUNDI PLAZA TAXI RANK USING THE SAME ROUTE.			
12.3	2206YH22076I10051908 - ULUNDI TO NONGOMA FROM ULUNDI PLAZA TAXI RANK JOIN PRINCESS MAGOGO ROAD AND PROCEED TO KIND DINIZULU HIGHWAY, TURN RIGHT INTO R66 AND PROCEED TO NONGOMA, OFF-LOAD AND LOAD. RETURN TO ULUNDI PLAZA TAXI RANK USING THE SAME ROUTE.			
12.4	2206YH2207EP10051913 - ULUNDI TO NKANDLA FROM ULUNDI PLAZA TAXI RANK JOIN PRINCESS MAGOGO ROAD AND JOIN R66 SOUTH AND JOIN R68 NORTH. TURN LEFT INTO NKANDLA ROAD AND PROCEED TO NKANDLA TAXI RANK, OFF-LOAD AND LOAD. RETURN TO ULUNDI PLAZA TAXI RANK USING THE SAME ROUTE.			

		transport Department: Transport Province of KwaZulu-Natal		GAZETTE LGKZNG34-2023-NOV REGION: ALL
1)	Application Nun	nber: APP0164922	2)	Gazette Number: LGKZNG34-2023-NOV
1	Applicant: SS N ID NO. 62072256 Association: ES		4)	Applicant Address: P.O BOX 2079 ESIKHAWINI
	Existing Licence ID NO. NOT APF	e Holder: NOT APPLICABLE PLICABLE	6)	3887 Existing Licence Holder Address: NOT APPLICABLE
7)	Type of applicat	ion: INCREASE IN CARRYING CAPACITY AND COV	8)	Operating Licence Number: LGKZN0703001203
1	Vehicle Type: M		10)	1 X 22 (SEATED) + 0 (STANDING)
	Region: KING C	ETSHWAYO	•	
12.1	2207YW220B8L0	0179114 - ESIKHAWINI TO KWADLANGEZWA.		
	FROM ESIKHAWINI AND THEREAFTER TURNING INTO MTHOMBONI ROAD ACROSS THE ROBOTS AND CARRYING STRAIGHT D1567 AND STRAIGHT ACROSS P2 (NGOYE ROAD) AND STRAIGHT INTO D361 AND THERE AFTER TURNING RIGHT TO UNGOYE UNIVERSITY, KWADLANGEZWA TAXI RANK (POST OFFICE) PICKING UP PASSENGERS AT KWADLANGEZWA TAXI RANK AND RETURN ALONG THE SAME ROUTE IN RESPECT OF ETA AND THE ROUTE DEPARTING KWADLANGEZWA TAXI RANK TO POST OFFICE, MFUNDO STREET, PICK UP AND DROP OFF PASSENGERS, STRAIGHT TO CROSS ROAD R102 TO ESIKHAWINI TAXI RANK SITUATED AT MTHOMBENI ROAD DROP OFF AND PICK UP, PASSENGERS AT ESIKHAWINI TAXI RANK AND RETURN ALONG THE SAME ROUTE IN RESPECT OF KTA, THE RETURN ROUTE FOR KTA SHALL EXACTLY BE SIMILAR AS THAT OF ETA BY DEFINITIO			
12.2	2207YW2207W30	00050655 - ESIKHAWINI (MPEMBENI) TO RICHARDS BAY		
	MPEMBENI (LEX PARKWAY), TUF	WINI TAXI RANK, TURN RIGHT INTO MTHOMBONI ROAD, CA ON TEA ROOM), TURN BACK ALONG D887, STRAIGHT DOWN IN LEFT INTO WEST CENTRAL ARTERIAL, CARRY STRAIGHT ALONG THE SAME ROUTE.	I THE B1	RAIGHT ACROSS MDLEBE MPUMA ROBOTS ALONG D887 TO 10 (P106), PAST MADLANKALA, TURN RIGHT INTO R34 (JOHN ROSS LION BOULEVARD, THEN LEFT INTO TAXI CITY RANK
12.3	DEPART ESIKHA DOWN THE B10		OSS PAI	MDLEBE MPUMA (EAST), INTO MELONI (P106). CARRY STRAIGHT RKWAY), TURN LEFT WEST CENTRAL ARTERIAL CARRY STRAIGHT , RETURN ALONG THE SAME ROUTE.
12.4	2207YW2207XJ0	0050654 - ESIKHAWINI TO EMPANGENI LOT 63		
	PARKWAY), STR	WINI RANK, TURN LEFT INTO MTHOMBONI ROAD, STRAIGH AIGHT INTO MAIN ROAD, OFF LOADING AT SPEEDY, TURN L , TURN RIGHT INTO MAXWELL STREET, THEN LEFT INTO LO	EFT INT)1567, TURN RIGHT INTO N2, LEFT INTO R34 (JOHN ROSS O PRESIDENT SWART AVENUE, OFF LOADING AT CENTRAL PARK, KI RANK EMPANGENI AND RETURN ALONG THE SAME ROUTE.
12.5	2207YW2207W30	00050648 - ESIKHAWINI TO RICHARDS BAY VIA ALTON		
	2. DEPART ESIKHAWINI RANK, LEFT INTO MTHOMBONI ROAD, RIGHT INTO MDLEBE MPUMA (EAST), INTO MELONI (P106), CARRY ON STRAIGHT DOWN THE B10 (P106), PAST MADLANKALA, TURN RIGHT INTO R34 (JOHN ROSS PARKWAY), TURN RIGHT INTO ALUMINA ALLEE, 100 METRES AWAY FROM THE ROAD, OFF LOADING AT BUS STOP (MARINGINI), RETURN. STRAIGHT ACROSS ALUMINA ALLEE, OFF LOADING AT AMALGAMATED, ENGINE GARAGE, IKHWEZI DEPORT BELL, SHELL GARAGE, ZCBF, DOLLAR DRIVE, TURN RIGHT AND LEFT INTO BULLION BOULEVARD AND TURN LEFT INTO TAXI RANK RICHARDSBAY, AND RETURN ALONG THE SAME ROUTE.			
12.6	2207YW2207XJ0	0050650 - ESIKHAWINI TO EMPANGENI RAIL		
	R34 (JOHN ROS RANK, OFF LOA STREET, THEN I TO EMPANGNI C MAXWELL STRE	S PARKWAY), STRAIGHT INTO TANNER ROAD, OFF LOADING DING THEN TURN INTO MAIN ROAD, TURN LEFT AND RIGHT LEFT INTO LOT 63 TAXI RANK, TURN RIGHT INTO N2 (NGOYA IRCLE, LEFT INTO TANNER ROAD, THEN RIGHT INTO B-RAN ET, LEFT INTO LOT 63, TAXI RANK EMPANGENI AND RETURI	GRANTI GRANTI X ROAL	I RIGHT INTO TANNER ROAD, TURN LEFT INTO R34, RIGHT INTO
12.7	2207YW2207XJ0	0050657 - ESIKHAWINI (PORT DUNFORD) TO EMPANGENI		
	STRAIGHT TO M MADLANKAL, TU MOTORS, LEFT	IRN LEFT INTO R34 (JOHN ROSS PARKWAY), TURN LEFT INT	IT INTO O TANN O GRAN	OM AND TURN BACK ALONG D537, TURN LEFT INTO D1597, MELONI (P106), CARRY STRAIGHT DOWNTHE B10 (P106), PAST ER ROAD, OFFLOADING AT KENTUCKY, POST OFFICE, EMRIC TAM HIGHWAY, TURN RIGHT INTO MAXWELL STREET, THEN LEFT

		transport Department: Transport Province of KwaZulu-Natal		GAZETTE LGKZNG34-2023-NOV REGION: ALL
1)	Application Nur	nber: APP0164983	2)	Gazette Number: LGKZNG34-2023-NOV
3)	Applicant: Z NG ID NO. 50050852 Association: MG		4)	Applicant Address: 210512 SHAYAMOYA ROAD EMBO HILLCREST PARK PINETOWN
5)	Existing Licence ID NO. NOT APP	e Holder: NOT APPLICABLE PLICABLE	6)	3610 Existing Licence Holder Address: NOT APPLICABLE
7)	Type of applicat	tion: NEW OPERATING LICENCE	8)	Operating Licence Number: LGKZN1503000476
9)	Vehicle Type: M	IINIBUS	10)	1 X 15 (SEATED) + 0 (STANDING)
11)	Region: DURBA	N WEST		
12.1	22068T2100H300	0050934 - MOPHELA TO RICHMOND		
	ROAD, TURN LE RICHMOND (CO	FT TO SHEPSTONE STREET TO TOWN, TURN RIGHT TO C RNER OF CHILLY STREET AND NELSON STREET), DIRECT ED TAXI RANK IN RICHMOND (CORNER CHILLY STREET AI NE STREET, RIGHT INTO R56 RICHMOND AND IXOPO MAII	CHILLY STF FAND RET ND NELSO	CHMOND, TURN RIGHT TO R56 RICHMOND AND IXOPO MAIN REET, RIGHT INTO NELSON STREET TO APPROVED TAXI RANK IN JRN. N STREET), INTO NELSON STREET, INTO CHILLY STREET, LEFT TO P24, PROCEED TO APPROVED TAXI RANK IN ESTON (P21),
12.2	22068T2100H300	0050936 - MOPHELA TO PIETERMARITZBURG.		
	FROM MOPHEL	A TO APPROVED TAXI RANK IN BERG STREET RANK NO. 2	2 – BELOW	RETIEF STREET.
	FROM APPROVED TAXI RANK IN MOPHELA WHICH IS SITUATED AT THE CORNER OF MEYIWA ROAD AND SANKOTSHE AND MOPHELA ROAD, INTO P430, INTO P385, WHICH BECOMES UITKOMST STREET, CROSS OVER TO VAN DE PLANK SQUARE (PICK UP PASSENGERS ONLY, NO OFF LOADIN PASSENGERS), BACK ONTO R103 TOWARDS UMLAAS ROAD, TURN RIGHT INTO R603, TOWARDS UMLAAS ROAD AND JOIN N3, TURN LEFT INTO CHURCH STREET / OLD GREYTOWN ROAD (R33), TURN RIGHT INTO EAST STREET, TURN LEFT INTO PIETERMARITZ STREET, TURN RIGHT INTO F STREET, TURN RIGHT INTO BERG STREET, TO THE RANK AT THE CORNER OF RETIEF AND BERG STREET, DIRECT AND RETURN.			LANK SQUARE (PICK UP PASSENGERS ONLY, NO OFF LOADING X3, TOWARDS UMLAAS ROAD AND JOIN N3, TURN LEFT INTO TURN LEFT INTO PIETERMARITZ STREET, TURN RIGHT INTO PINE
	FROM APPROVE	ED TAXI RANK IN BERG STREET (RANK NO.2) TO APPROV	ED TAXI R	ANK IN MOPHELA.
	N3, INTO P385 A	REET RANK (NO. 2), RIGHT INTO EAST STREET, WHICH BI ND INTO P430 AND PROCEED TO APPROVED TAXI RANK D), DIRECT AND RETURN.	ECOMES E IN MOPHE	CHO ROAD, INTO AND ALONG ORTHMANN ROAD, INTO AND ALONG A (AT THE CORNER OF MEYIWA ROAD AND SANKONTSHE AND
12.3	22068T2209WC1	0050935 - ESTON TAXI RANK (P21) TO ISIPINGO		
	INBOUND.			
	FROM APPROVE	ED TAXI RANK AT ESTON (P21) INTO UMBUMBULU ROAD (OF ISIPINGO MAIN ROAD, TURN LEFT INTO ISIPINGO TAX	(R603), TUF I RANK, OF	RN LEFT AT FOLWENI OFF-RAMP AND INTO ISIPINGO, AT POSITE ISIPINGO RAILWAY STATION, DIRECT AND RETURN
	OUTBOUND.			
	FROM APPROVE	ED TAXI RANK IN ISIPINGO (OPPOSITE ISIPINGO RAILWAY UMBULU ROAD (R603) AND PROCEED TO APPROVED TAX	STATION)	, TURN RIGHT INTO ISIPINGO INTERSECTION AND PROCEED ESTON (P21), DIRECT AND RETURN.
12.4		0050937 - ESTON RANK (P21) TO MOPHELA.		· // · · · · · · · · · · · · · · · · ·
	OUTBOUND: FR TAXI RANK (P43		INTO (D72)	MOPHELA ROAD, VIA NJOBOKAZI DRIVE, PROCEED TO MOPHELA
	ALTERNATIVEL	Y, TURN RIGHT TO MEYIWA ROAD TO MCOYI AT MPUMAL	ANGA TAX	I RANK, DIRECT AND RETURN.
	INBOUND: FRO ESTON (P21).	M APPROVED TAXI RANK IN MOPHELA (430), INTO MOPHE	ELA ROAD	VIA NJOBOKAZI, INTO P489, PROCEED TOWARDS TAXI RANK AT

		transport		GAZETTE
2		Department:		
		Transport		LGKZNG34-2023-NOV
	AND AND A SAME	Province of KwaZulu-Natal		REGION: ALL
1)	Application Nun	nber: APP0164946	2)	Gazette Number: LGKZNG34-2023-NOV
3)	Applicant: RS N ID NO. 79080453 Association: NE		4)	Applicant Address: 05 ORIENT DRIVE 329 IRIENT GARDENS ISIPINGO 4000
5)	Existing Licence ID NO. 56082451	e Holder: DS PILLAY 150086	6)	Existing Licence Holder Address: 55 CLEGDALE GARDENS BRIADALE, NEWLANDS WEST DURBAN 4052
7)	Type of applicat	tion: NORMAL TRANSFER	8)	Operating Licence Number: LGKZN1403000883
9)	Vehicle Type: M	INIBUS	10)	1 X 13 (SEATED) + 0 (STANDING)
11)	Region: GREAT	ER NORTH		
12.1	FROM NEWLAN	ONG INTO THE N3, ALONG THE N3 INTO BEREA NORTH		RIGHT INTO BRIARDALE DRIVE, RIGHT INTO INANDA ROAD, RIGHT UTCH ROAD, INTO ALICE STREET, AND PROCEED TO RANK NO.69
12.2	FROM NEWLANI WEST DRIVE RIG INTO ALPINE RC AND PROCEED	GHT INTO INANDA ROAD (M21)AND ALONG ANY OF THE DAD INTO BRICKFIELD ROAD LEFT INTO RAMSAY AVEN	E FOLLOWING IUE, INTO BEF	OUTES WITHIN THE NEWLANDS WEST AREA INTO NEWLANDS ROUTES: I. RIGHT INTO THE N2 LEFT INTO UMGENI ROAD, RIGHT REA ROAD NORTH INTO OLD DUTCH ROAD INTO ALICE STREET INTO SOLDIERS WAY, RIGHT INTO PINE STREET, RIGHT INTO
		ROM PICKING UP ON FORWARD LEG BETWEEN ALPINE TWEEN ALPINE AND BRICKFIELD ROAD).	E ROAD AND E	BRICKFIELD ROAD) (RE RESTRICTED FROM SETTING DOWN ON
	UMGENI ROAD,	SOLDIERS WAY, RIGHT INTO PINÈ STREET, RIGHT INTO IG FIELD STREET, LEFT INTO QUEEN STREET, RIGHT II	O FIELD STRE	TO SEA COW ROAD, RIGHT INTO NORTH COAST ROAD, INTO EET, AND PROCEED TO THE TAXI STOP ON FIELD STREET OR STREET, RIGHT INTO ALICE STREET AND PROCEED TO RANK
	(RESTRICTED FI	ROM PICKING UP ON FORWARD LEG ALONG UMGENI F	ROAD. RE RES	STRICTED FROM SETTING DOWN ON RETURN LEG ALONG UMGENI
	ON THE RETURN		E SET DOWN	UNTIL REACHING NEWLANDS WEST DRIVE OR BRIARDALE DRIVE.
12.3	2206LA21004R00	0049136 - DURBAN TO NEWLANDS.		
	N2,LEFT INTO TH			LD STREET, INTO CANONGATE ROAD, INTO THE N3,INTO THE S WEST DRIVE OR BRIARDALE DRIVE AND CONTINUE ALONG ANY
	ALTERNATIVE			
	N2LEFT INTO TH	STOP ON FIELD SREET, ALONG FIELD STREET, LEFT I IE M19 OFF RAMP LEFT INTO INANDA ROAD, LEFT INTO NDS WEST ROUTES TO NEWLANDS/WESTRIDGE.	NTO LEOPON D NEWLANDS	D STREET, INTO CANONGATE ROAD, INTO THE N3INTO THE WEST DRIVE OR BRIARDALE DRIVE AND CONTINUE ALONG ANY
	ALTERNATIVEL	1.		
	INTO THE M19 C	STOP ON FIELD STREET, ALONG FIELD STREET LEFT FF – RAMP, LEFT INTO INANDA ROAD, LEFT INTO NEW		LD STREET, INTO CANONGATE ROAD, INTO N3, INTO N2, LEFT DRIVE.
	OR BRIARDALE DRI	VE AND CONTINUE ALONG ANY OF THE NEWLANDS W	EST ROUTES	TO NEWLANDS WEST /WESTRIDGE.
	ALTERNATIVELY	(
	FROM THE TAX UMGENI ROAD (OR	I STOP ON FIELD STREET, ALONG FIELD STREET INTO M19), RIGHT INTO THE N2 OFF – RAMP	ALBERT STR	EET, INTO UMGENI ROAD INTO NORTH COAST ROAD [INTO
		DAST ROAD, RIGHT INTO SEA COW LAKE ROAD, INTO I	NANDA ROAD	AND PROCEED AS IN (1.3).
12.4	FROM NEWLANI PROJECT),INTO	0049137 - NEWLANDS WEST TO DURBAN METRO DS WEST (CASTLEHILL AREA/MILARINA DRIVE, VIA NEV BRIARDALE DRIVE, ALONG BRIARDALE DRIVE, RIGHT H ROAD, INTO ALICE STREET AND PROCEED TO RANK	INTO INANDA	ROAD, RIGHT INTO THE N2, INTO N3, INTO BEREA ROAD NORTH,

		transport		GAZETTE
Q		Department:		LGKZNG34-2023-NOV
4		Transport Province of KwaZulu-Natal		REGION: ALL
1)	Application Nur	nber: APP0164947	2)	Gazette Number: LGKZNG34-2023-NOV
3)	Applicant: PM N ID NO. 75081403 Association: AN		4)	Applicant Address: P.O. BOX 60049 PHOENIX 4068
5)	Existing Licenc ID NO. NOT APP	e Holder: NOT APPLICABLE PLICABLE	6)	Existing Licence Holder Address: NOT APPLICABLE
7)	Type of applica	tion: NEW OPERATING LICENCE	8)	Operating Licence Number: LGKZN1403001996
9)	Vehicle Type: N		10)	1 X 15 (SEATED) + 0 (STANDING)
11)	Region: GREAT			
12.1		0053490 - AMAOTI TO BESTER'S TAXI RANK.		
	HIGHWAY (M25)			DL, LEFT INTO MAIN ROAD 93, ALONG MR93, INTO KWAMASHU EED ALONG THE ON-RAMP TO M25, TURN RIGHT INTO BESTER?S
	FROM BESTER' ALONG MR93, T	- AXI RANK TO AMAOTI S TAXI RANK (CORNER INDUSTRIAL PARK ROAD / I		STRIAL PARK ROAD, RIGHT INTO THE ON-RAMP TO MAIN ROAD 93, SCHOOL AND PROCEED TO ANY OF THE INNER CIRCLE POINTS /
				NHAM DRIVE, LEFT INTO LENHAM DRIVE, LEFT INTO WESTHAM IFORMAL RANKS ON ROAD D403 IN AMAOTI.
12.2	FROM ANY OF T SCHOOL, LEFT INTO UMGENI R TURN RIGHT IN STREET, RIGHT	INTO MAIN ROAD 93, ALONG MR93, INTO KWAMÀSI OAD, LEFT INTO ARGYLE ROAD, RIGHT INTO BRIC TO BAY TERRACE, RIGHT INTO STANGER STREET, INTO FIELD STREET - (AND PROCEED TO SOLDIEF	HU HIĞHWAY (M2 KHILL ROAD, INTC , LEFT INTO ORDN R'S WAY TAXI RAN	D403, (MFEKA'S KRAAL), ALONG D403, PASSING LANGALIBALELE 5), INTO NORTH COAST ROAD (R102), ALONG NORTH COAST ROAD 9 POINT ROAD, OFF-LOADING PASSENGERS ALONG POINT ROAD, IANCE ROAD, LEFT INTO SOLDIER'S WAY, RIGHT INTO QUEEN IK, OR, LEFT INTO LEOPOLD STREET, RIGHT INTO WARWICK K). AND RETURN TO AMAOTI ALONG ROUTE 1.5 TO 1.8.
12.3	FROM ANY OF 1 LEFT INTO MR9 QUEEN STREET	3, INTO KWAMASHU HIGHWAY (M25), INTO NORTH	COAST ROAD (R1 DLDIER'S WAY TA	EKA'S KRAAL), ALONG D403 PASSING LANGALIBALELE SCHOOL, 02), INTO UMGENI ROAD – (INTO SOLDIER'S WAY, RIGHT INTO XI RANK), OR RIGHT INTO LEOPOLD STREET, RIGHT INTO DTAXI RANK.
	ALONG THE N3,	OVE ROUTE INTO KWAMASHU HIGHWAY (M25), TU	Y ROAD AND PRO	HE ON-RAMP TO THE N2, LEFT INTO THE ON-RAMP TO THE N3, CEED TO CENTENARY ROAD TAXI RANK), OR (INTO ALICE STREET,
	OFF-RAMP TO I ROAD (M21), AL	(1) ABOVE, INTO KWAMASHU HIGHWAY (M25), TUR NANDA ROAD (M21), INTO SEA COW LAKE ROAD, R	RIGHT INTO NORTI	E ON-RAMP TO THE N2, ALONG THE N2 – (TURN LEFT INTO THE H COAST ROAD, OR, TURN LEFT INTO THE OFF-RAMP TO INANDA – INTO UMGENI ROAD (R102), AND PROCEED TO SOLDIER'S WAY
	THE ROAD WHI			NG TO D403, - (RIGHT ALONG AND LEFT INTO D403, OR, FOLLOW FT INTO MR93, INTO KWAMASHU HIGHWAY (M25), AND ALONG ANY
	HIGHWAY (M25) PROCEED TO A	AOTI 'S WAY TAXI RANK INTO FIELD STREET, INTO ALBE , ALONG M25, INTO MAIN ROAD 93, ALONG MR93, 1	TURN RIGHT INTO RANKS ON ROAD I) UMGENI ROAD, INTO NORTH COAST ROAD, INTO KWAMASHU D403, ALONG D403 PASSING LANGALIBALELE SCHOOL, AND D403 (MFEKA'S KRAAL). RESTRICTED FROM PICKING UP AT KWA I ON THE RETURN JOURNEY.
	N3 WESTERN F HIGHWAY (MR2 RETURN ROUTE	'S WAY TAXI RANK INTO FIELD STREET, LEFT INTO REEWAY, ALONG THE N3, LEFT INTO THE ON-RAMI 5), INTO MR93, AND CONTINUE AS PER THE RETUF E	P TO THE N2, INTO NN ROUTE 1 ABOV	
	NORTH COAST	ROAD, INTO KWAMASHU HIGHWAY (M25), INTO MR		STREET, LEFT INTO ALBERT STREET, INTO UMGENI ROAD, INTO E AS PER THE RETURN ROUTE ALTERNATIVE RETURN ROUTE.
12.4	FROM ANY OF T	E SCHOOL, TURN LEFT INTO MAIN ROAD 93, INTO P	KWAMASHU HIGH	D403 (MFEKA'S KRAAL), ALONG ROAD D403, PASSING WAY (M25), LEFT INTO THE ON-RAMP TO THE N2, LEFT ALONG THE O MOUNT EDGECOMBE, OUTSIDE THE HOTEL AND RETURN.
12.5	2206RT2206U20	0053491 - AMAOTI TO VERULAM		
	SCHOOL, LEFT R102, RIGHT IN	INTO MAIN ROAD 92, ALONG MR93 INTO KWAMASH	IU HIGHWAY, LEF	AL, ON ROAD D403, ALONG D403 PASSING LANGALIBALELE T INTO THE ON-TAMP TO THE PROVINCIAL ROAD (R102), ALONG ELAND STREET AND PROCEED TO AN APPROVED TAXI RANK ON



transport

Department: Transport **Province of KwaZulu-Natal**

GAZETTE LGKZNG34-2023-NOV REGION: ALL

12.6 2206RT2206U800053492 - AMAOTI TO UMHLANGA ROCKS

	FROM ANY OF THE INNER CIRCLE POINTS / INFORMAL RANKS ON ROAD D403 (MFEKA'S KRAAL), ALONG D403, TURNING LEFT JOINING WESTHAM DRIVE, LEFT INTO LENHAM DRIVE, RIGHT INTO NORTHERN DRIVE, LEFT INTO PHOENIX HIGHWAY, ALONG PHOENIX HIGHWAY, TURNING RIGHT INTO THE ON-RAMP TO M41, ALONG M41, LEFT INTO THE OFF-RAMP TO UMHLANGA ROCKS DRIVE (M12), LEFT INTO UMHLANGA ROCKS DRIVE, ALONG M12, TURN RIGHT INTO LIGHTHOUSE ROAD, LEFT INTO TANAGER WAY AND PROCEED TO AN APPROVED TAXI RANK ON TANAGER WAY.
12.7	2206RT2206LS00053489 - 1. AMAOTI TO CROSS ROADS (KWAMASHU).
	FROM AMAOTI (INNER CIRCLE POINTS), ALONG D403 PASS LANGALIBALELE SCHOOL, LEFT INTO MAIN ROAD 93, ALONG MR93, INTO KWAMASHU HIGHWAY (M25), TURN LEFT INTO THE OFF-RAMP TO MALANDELA ROAD / MR93 (CROSS ROADS) TAXI RANK AND RETURN ALONG THE SAME ROUTE.
	RETURN ROUTE 4
	4.2. KWAMASHU CROSS ROADS TO AMAOTI
	FROM KWAMASHU CROSS ROADS TAXI RANK (CORNER OF MALANDELA ROAD / MR93), INTO MALANDELA ROAD, LEFT INTO THE ON-RAMP TO KWAMASHU HIGHWAY (M25), INTO MAIN ROAD 93, ALONG MAIN ROAD 93, TURN RIGHT INTO D403, ALONG D403, PASSING LANGALIBALELE SCHOOL AND PROCEED TO ANY OF THE INNER CIRCLE POINTS / INFORMAL RANKS ON ROAD D403 IN AMAOTI.

		transport Department: Transport Province of KwaZulu-Natal		GAZETTE LGKZNG34-2023-NOV REGION: ALL
1)	Application Nun	nber: APP0165325	2)	Gazette Number: LGKZNG34-2023-NOV
3)	Applicant: H NT ID NO. 70021254 Association: NC	410083	4)	Applicant Address: HOUSE NO 169 AZALEA PLESSISLAER PIETERMARITZBURG 3201
5)	Existing Licence ID NO. NOT APF	e Holder: NOT APPLICABLE PLICABLE	6)	Existing Licence Holder Address: NOT APPLICABLE
7)	Type of applicat	tion: NEW OPERATING LICENCE	8)	Operating Licence Number: NOTAVAILABLE
9)	Vehicle Type: M	OTORCAR	10)	1 X 5 (SEATED) + 0 (STANDING)
11)	Region: UMGUN	IGUNDLOVU		
12.1	KZPRERC29485 THEREFROM AN		E IN PIETERMARIT	ZBURG TO POINTS WITHIN THE RADIUS OF 50 (FIFTY) KILOMETERS

		transport Department: Transport Province of KwaZulu-Natal		GAZETTE LGKZNG34-2023-NOV REGION: ALL
1)	Application Nun	ber: APP0165472	2)	Gazette Number: LGKZNG34-2023-NOV
3)	Applicant: JR No ID NO. 77072255 Association: NC	502080	4)	Applicant Address: P O BOX 5890 MTUBATUBA 3935
5)	Existing Licence ID NO. 85102856	e Holder: SF NHLENYAMA 559082	6)	Existing Licence Holder Address: P O BOX 6554 MTUBATUBA 3935
7)	Type of applicat	ion: NORMAL TRANSFER	8)	Operating Licence Number: LGKZN0604000209
9)	Vehicle Type: M	OTORCAR	10)	1 X 4 (SEATED) + 0 (STANDING)
11)	Region: UMKHA	NYAKUDE		
12.1	KZPRERC283270	02 - FROM KFC IN MTUBATUBA PLAZA TO VARIOU	S DESTINATION PO	DINTS WITHIN A FIFTY (50) KILOMETERS RADIUS AND RETURN.

2	Department: Transport Province of Kv			GAZETTE LGKZNG34-2023-NOV REGION: ALL
1)	Application Number: APP0165520		2)	Gazette Number: LGKZNG34-2023-NOV
3)	Applicant: ZW ZONDI ID NO. 6610105962088 Association: BABANANGO TAXI AS	SOCIATION	4)	Applicant Address: P O BOX 76 BABANANGO 3850
5)	Existing Licence Holder: NOT APPL ID NO. NOT APPLICABLE	ICABLE	6)	Existing Licence Holder Address: NOT APPLICABLE
7)	Type of application: NEW OPERATI	NG LICENCE	8)	Operating Licence Number: LGKZN0803000158
9)	Vehicle Type: MINIBUS		10)	1 X 15 (SEATED) + 0 (STANDING)
11)	Region: ZULULAND			
12.1	RETURN ALONG THE SAME ROUTE.	G P250 BECOMING R68 TO NQ	UTHU, R68 WHIC	CH JOINS WITH R33 AND PROCEED TO DUNDEE TAXI RANK AND
12.2	2207FP2206WA10047973 - BABANANG FROM BABANANGO TAXI RANK ALON RANK AND RETURN ALONG THE SAM	g R34 Joining with R66 thro	OUGH ESHOWE,	GINGINDLOVU BECOMING R102 ONTO P415 TO MANDINI TAXI
12.3	2207FP2206RK10047974 - BABANANG	D TO PINETOWN		
	FROM BABANANGO TAXI RANK, ALON		R66 THROUGH	ESHOWE, GINGINDLOVU ON R102 BECOMING M41, LEFT ONTO N2
	ALONG THE SAME ROUTE.	ION, LEFT MT3, RIGHT OLD MA	IN ROAD, RIGHT	MOODIE STREET, RIGHT HILL STREET TAXI RANK AND RETURN
12.4		· ·	IN ROAD, RIGHT	MOODIE STREET, RIGHT HILL STREET TAXI RANK AND RETURN
12.4	ALONG THE SAME ROUTE. 2207FP2207EP10047975 - BABANANGO	D TO NKANDLA		MOODIE STREET, RIGHT HILL STREET TAXI RANK AND RETURN 8,P226 TO ITS JUNCTION WITH P50 TO NKANDLA TAXI RANK AND
12.4	ALONG THE SAME ROUTE. 2207FP2207EP10047975 - BABANANGO FROM BABANANGO TAXI RANK, ALON	D TO NKANDLA IG R34 TO JOIN WITH P225 ALC		MOODIE STREET, RIGHT HILL STREET TAXI RANK AND RETURN
	ALONG THE SAME ROUTE. 2207FP2207EP10047975 - BABANANGO FROM BABANANGO TAXI RANK, ALON RETURN ALONG THE SAME ROUTE. 2207FP2207J510047976 - BABANANGO	D TO NKANDLA IG R34 TO JOIN WITH P225 ALC D TO VRYHEID G P573 TO R34 NORTH, P47/1,	DNG P225 TO R6 P34/3, VRYHEID	MOODIE STREET, RIGHT HILL STREET TAXI RANK AND RETURN
	ALONG THE SAME ROUTE. 2207FP2207EP10047975 - BABANANGO FROM BABANANGO TAXI RANK, ALON RETURN ALONG THE SAME ROUTE. 2207FP2207J510047976 - BABANANGO FROM BABANANGO TAXI RANK,ALON	D TO NKANDLA IG R34 TO JOIN WITH P225 ALC D TO VRYHEID G P573 TO R34 NORTH, P47/1, ID RETURN ALONG THE SAME	DNG P225 TO R6 P34/3, VRYHEID	MOODIE STREET, RIGHT HILL STREET TAXI RANK AND RETURN 8,P226 TO ITS JUNCTION WITH P50 TO NKANDLA TAXI RANK AND
12.5	ALONG THE SAME ROUTE. 2207FP2207EP10047975 - BABANANGO FROM BABANANGO TAXI RANK, ALON RETURN ALONG THE SAME ROUTE. 2207FP2207J510047976 - BABANANGO FROM BABANANGO TAXI RANK,ALON STREET,MASON STREET TO RANK AN 2207FP2206Y410047977 - BABANANGO	D TO NKANDLA IG R34 TO JOIN WITH P225 ALC D TO VRYHEID G P573 TO R34 NORTH, P47/1, ID RETURN ALONG THE SAME D TO MELMOTH	DNG P225 TO R6 P34/3, VRYHEID ROUTE.	MOODIE STREET, RIGHT HILL STREET TAXI RANK AND RETURN 8,P226 TO ITS JUNCTION WITH P50 TO NKANDLA TAXI RANK AND
12.5	ALONG THE SAME ROUTE. 2207FP2207EP10047975 - BABANANGO FROM BABANANGO TAXI RANK, ALON RETURN ALONG THE SAME ROUTE. 2207FP2207J510047976 - BABANANGO FROM BABANANGO TAXI RANK,ALON STREET,MASON STREET TO RANK AN 2207FP2206Y410047977 - BABANANGO	D TO NKANDLA IG R34 TO JOIN WITH P225 ALC D TO VRYHEID G P573 TO R34 NORTH, P47/1, ID RETURN ALONG THE SAME D TO MELMOTH IG P573 TO R34 SOUTH TO ME	DNG P225 TO R6 P34/3, VRYHEID ROUTE.	MOODIE STREET, RIGHT HILL STREET TAXI RANK AND RETURN 8,P226 TO ITS JUNCTION WITH P50 TO NKANDLA TAXI RANK AND PLAZA RANK STRETCH CRESCENT,MARKET STREET,TRECHT
12.5 12.6	ALONG THE SAME ROUTE. 2207FP2207EP10047975 - BABANANGO FROM BABANANGO TAXI RANK, ALON RETURN ALONG THE SAME ROUTE. 2207FP2207J510047976 - BABANANGO FROM BABANANGO TAXI RANK, ALON STREET,MASON STREET TO RANK AN 2207FP2206Y410047977 - BABANANGO FROM BABANANGO TAXI RANK, ALON 2207FP2206YW00047978 - BABANANG FROM BABANANGO TAXI RANK, ALON P244/-1 TO MAHLABATHINI AND RETU	D TO NKANDLA IG R34 TO JOIN WITH P225 ALC D TO VRYHEID G P573 TO R34 NORTH, P47/1, ID RETURN ALONG THE SAME D TO MELMOTH IG P573 TO R34 SOUTH TO ME O TO MAHLABATHINI IG P573 TO R34 TO JOIN JUNC RN ALONG THE SAME ROUTE	DNG P225 TO R6 P34/3, VRYHEID ROUTE. LMOTH TAXI RA TION WITH P301	MOODIE STREET, RIGHT HILL STREET TAXI RANK AND RETURN 8,P226 TO ITS JUNCTION WITH P50 TO NKANDLA TAXI RANK AND PLAZA RANK STRETCH CRESCENT,MARKET STREET,TRECHT
12.5 12.6	ALONG THE SAME ROUTE. 2207FP2207EP10047975 - BABANANGO FROM BABANANGO TAXI RANK, ALON RETURN ALONG THE SAME ROUTE. 2207FP2207J510047976 - BABANANGO FROM BABANANGO TAXI RANK, ALON STREET,MASON STREET TO RANK AN 2207FP2206Y410047977 - BABANANGO FROM BABANANGO TAXI RANK, ALON 2207FP2206YW00047978 - BABANANG FROM BABANANGO TAXI RANK, ALON	D TO NKANDLA IG R34 TO JOIN WITH P225 ALC D TO VRYHEID G P573 TO R34 NORTH, P47/1, ID RETURN ALONG THE SAME D TO MELMOTH IG P573 TO R34 SOUTH TO ME O TO MAHLABATHINI IG P573 TO R34 TO JOIN JUNC RN ALONG THE SAME ROUTE	DNG P225 TO R6 P34/3, VRYHEID ROUTE. LMOTH TAXI RA TION WITH P301	MOODIE STREET, RIGHT HILL STREET TAXI RANK AND RETURN 8,P226 TO ITS JUNCTION WITH P50 TO NKANDLA TAXI RANK AND PLAZA RANK STRETCH CRESCENT,MARKET STREET,TRECHT NK AND RETURN ALONG THE SAME ROUTE.
12.5 12.6 12.7 12.8	ALONG THE SAME ROUTE. 2207FP2207EP10047975 - BABANANGO FROM BABANANGO TAXI RANK, ALON RETURN ALONG THE SAME ROUTE. 2207FP2207J510047976 - BABANANGO FROM BABANANGO TAXI RANK, ALON STREET,MASON STREET TO RANK AN 2207FP2206Y410047977 - BABANANGO FROM BABANANGO TAXI RANK, ALON 2207FP2206YW00047978 - BABANANG FROM BABANANGO TAXI RANK, ALON P244/-1 TO MAHLABATHINI AND RETU 2207FP2207FQ00047979 - BABANANGO FROM BABANANGO TAXI RANK, ALON P244/-1 TO MAHLABATHINI AND RETU	D TO NKANDLA IG R34 TO JOIN WITH P225 ALC D TO VRYHEID G P573 TO R34 NORTH, P47/1, ID RETURN ALONG THE SAME D TO MELMOTH IG P573 TO R34 SOUTH TO ME O TO MAHLABATHINI IG P573 TO R34 TO JOIN JUNC RN ALONG THE SAME ROUTE D TO NQUTHU IG ROAD P573,R34 SOUTH,P25	DNG P225 TO R6 P34/3, VRYHEID ROUTE. LMOTH TAXI RA TION WITH P301 EITHER DIRECT	MOODIE STREET, RIGHT HILL STREET TAXI RANK AND RETURN 8,P226 TO ITS JUNCTION WITH P50 TO NKANDLA TAXI RANK AND PLAZA RANK STRETCH CRESCENT,MARKET STREET,TRECHT NK AND RETURN ALONG THE SAME ROUTE.
12.5 12.6 12.7	ALONG THE SAME ROUTE. 2207FP2207EP10047975 - BABANANGO FROM BABANANGO TAXI RANK, ALON RETURN ALONG THE SAME ROUTE. 2207FP2207J510047976 - BABANANGO FROM BABANANGO TAXI RANK, ALON STREET,MASON STREET TO RANK AN 2207FP2206Y410047977 - BABANANGO FROM BABANANGO TAXI RANK, ALON 2207FP2206YW00047978 - BABANANG FROM BABANANGO TAXI RANK, ALON P244/-1 TO MAHLABATHINI AND RETU 2207FP2207FQ00047979 - BABANANGO FROM BABANANGO TAXI RANK, ALON	D TO NKANDLA IG R34 TO JOIN WITH P225 ALC D TO VRYHEID G P573 TO R34 NORTH, P47/1, ID RETURN ALONG THE SAME D TO MELMOTH IG P573 TO R34 SOUTH TO ME O TO MAHLABATHINI IG P573 TO R34 TO JOIN JUNC RN ALONG THE SAME ROUTE D TO NQUTHU IG ROAD P573,R34 SOUTH,P25	DNG P225 TO R6 P34/3, VRYHEID ROUTE. LMOTH TAXI RA TION WITH P301 EITHER DIRECT	MOODIE STREET, RIGHT HILL STREET TAXI RANK AND RETURN 8,P226 TO ITS JUNCTION WITH P50 TO NKANDLA TAXI RANK AND PLAZA RANK STRETCH CRESCENT,MARKET STREET,TRECHT NK AND RETURN ALONG THE SAME ROUTE. INTO ULUNDI AND PROCEED ONTO P52/1 TO ITS JUNCTION WITH FROM ULUNDI OR FROM MAHLABATHINI.
12.5 12.6 12.7 12.8	ALONG THE SAME ROUTE. 2207FP2207EP10047975 - BABANANGO FROM BABANANGO TAXI RANK, ALON RETURN ALONG THE SAME ROUTE. 2207FP2207J510047976 - BABANANGO FROM BABANANGO TAXI RANK, ALON STREET,MASON STREET TO RANK AN 2207FP2206Y410047977 - BABANANGO FROM BABANANGO TAXI RANK, ALON 2207FP2206YW00047978 - BABANANG FROM BABANANGO TAXI RANK, ALON P244/-1 TO MAHLABATHINI AND RETU 2207FP2207FQ00047979 - BABANANGO FROM BABANANGO TAXI RANK, ALON ROUTE. 2207FP12059J10047981 - BABANANGO FROM BABANANGO ALONG R68 THRO	D TO NKANDLA IG R34 TO JOIN WITH P225 ALC D TO VRYHEID G P573 TO R34 NORTH, P47/1, ID RETURN ALONG THE SAME D TO MELMOTH IG P573 TO R34 SOUTH TO ME O TO MAHLABATHINI IG P573 TO R34 TO JOIN JUNC RN ALONG THE SAME ROUTE D TO NQUTHU IG ROAD P573,R34 SOUTH,P25 D TO JOHANNESBURG DUGH NQUTHU, BLOOD RIVER I23 INTO N3, BYPASS HEIDELB	DNG P225 TO R6 P34/3, VRYHEID ROUTE. LMOTH TAXI RA TION WITH P301 EITHER DIRECT 50 BECOMING R6 AND INTO AND	MOODIE STREET, RIGHT HILL STREET TAXI RANK AND RETURN 8,P226 TO ITS JUNCTION WITH P50 TO NKANDLA TAXI RANK AND PLAZA RANK STRETCH CRESCENT,MARKET STREET,TRECHT NK AND RETURN ALONG THE SAME ROUTE. INTO ULUNDI AND PROCEED ONTO P52/1 TO ITS JUNCTION WITH FROM ULUNDI OR FROM MAHLABATHINI.
12.5 12.6 12.7 12.8	ALONG THE SAME ROUTE. 2207FP2207EP10047975 - BABANANGO FROM BABANANGO TAXI RANK, ALON RETURN ALONG THE SAME ROUTE. 2207FP2207J510047976 - BABANANGO FROM BABANANGO TAXI RANK, ALON STREET, MASON STREET TO RANK AN 2207FP2206Y410047977 - BABANANGO FROM BABANANGO TAXI RANK, ALON 2207FP2206YW00047978 - BABANANGO FROM BABANANGO TAXI RANK, ALON P244/-1 TO MAHLABATHINI AND RETU 2207FP2207FQ00047979 - BABANANGO FROM BABANANGO TAXI RANK, ALON ROUTE. 2207FP12059J10047981 - BABANANGO FROM BABANANGO ALONG R68 THRO N11 TO VOLKSRUST TO R23 ALONG	D TO NKANDLA IG R34 TO JOIN WITH P225 ALC D TO VRYHEID G P573 TO R34 NORTH, P47/1, ID RETURN ALONG THE SAME D TO MELMOTH IG P573 TO R34 SOUTH TO ME O TO MAHLABATHINI IG P573 TO R34 TO JOIN JUNC RN ALONG THE SAME ROUTE D TO NQUTHU IG ROAD P573,R34 SOUTH,P25 D TO JOHANNESBURG DUGH NQUTHU, BLOOD RIVER I23 INTO N3, BYPASS HEIDELB TE.	DNG P225 TO R6 P34/3, VRYHEID ROUTE. LMOTH TAXI RA TION WITH P301 EITHER DIRECT 50 BECOMING R6 AND INTO AND	MOODIE STREET, RIGHT HILL STREET TAXI RANK AND RETURN 8,P226 TO ITS JUNCTION WITH P50 TO NKANDLA TAXI RANK AND PLAZA RANK STRETCH CRESCENT,MARKET STREET,TRECHT NK AND RETURN ALONG THE SAME ROUTE. INTO ULUNDI AND PROCEED ONTO P52/1 TO ITS JUNCTION WITH FROM ULUNDI OR FROM MAHLABATHINI. 88 ALONG R68 DIRECT TO NQUTHU AND RETURN ALONG THE SAME ALONG THE R34, BYPASS UTRECHT, NEWCASTLE, RIGHT INTO THE
12.5 12.6 12.7 12.8	ALONG THE SAME ROUTE. 2207FP2207EP10047975 - BABANANGO FROM BABANANGO TAXI RANK, ALON RETURN ALONG THE SAME ROUTE. 2207FP2207J510047976 - BABANANGO FROM BABANANGO TAXI RANK, ALON STREET,MASON STREET TO RANK AN 2207FP2206Y410047977 - BABANANGO FROM BABANANGO TAXI RANK, ALON 2207FP2206YW00047978 - BABANANGO FROM BABANANGO TAXI RANK, ALON P244/-1 TO MAHLABATHINI AND RETU 2207FP2207FQ00047979 - BABANANGO FROM BABANANGO TAXI RANK, ALON P244/-1 TO MAHLABATHINI AND RETU 2207FP12059J10047981 - BABANANGO FROM BABANANGO TAXI RANK, ALON ROUTE. 2207FP12059J10047981 - BABANANGO FROM BABANANGO ALONG R68 THRO N11 TO VOLKSRUST TO R23 ALONG FROM BABANANGO ALONG R68 THRO N11 TO VOLKSRUST TO R23 ALONG FROM BABANANGO TAXI RANK ALON GLIDE-OFF.ALTERNATIVE:11.1. N2, LE AT TEACHER CENTRE AND RETURNA	D TO NKANDLA IG R34 TO JOIN WITH P225 ALC D TO VRYHEID G P573 TO R34 NORTH, P47/1, ID RETURN ALONG THE SAME D TO MELMOTH IG P573 TO R34 SOUTH TO ME O TO MAHLABATHINI IG P573 TO R34 TO JOIN JUNC RN ALONG THE SAME ROUTE D TO NAUTHU IG ROAD P573,R34 SOUTH,P25 D TO JOHANNESBURG DUGH NQUTHU, BLOOD RIVER 123 INTO N3, BYPASS HEIDELB TE. D TO DURBAN G ROAD P573, R34 SOUTH TO FT M41,LEFT M4, PRINCE ALFF LONG THE SAME ROUTE.11.2	DNG P225 TO R6 P34/3, VRYHEID ROUTE. LMOTH TAXI RA TION WITH P301 EITHER DIRECT 30 BECOMING R6 AND INTO AND ERG TO M2 TO F R66 PAST MELM RED STREET, RI N2, LEFT P445,	MOODIE STREET, RIGHT HILL STREET TAXI RANK AND RETURN 8,P226 TO ITS JUNCTION WITH P50 TO NKANDLA TAXI RANK AND PLAZA RANK STRETCH CRESCENT,MARKET STREET,TRECHT NK AND RETURN ALONG THE SAME ROUTE. INTO ULUNDI AND PROCEED ONTO P52/1 TO ITS JUNCTION WITH FROM ULUNDI OR FROM MAHLABATHINI. 88 ALONG R68 DIRECT TO NQUTHU AND RETURN ALONG THE SAME ALONG THE R34, BYPASS UTRECHT, NEWCASTLE, RIGHT INTO THE
12.5 12.6 12.7 12.8	ALONG THE SAME ROUTE. 2207FP2207EP10047975 - BABANANGO FROM BABANANGO TAXI RANK, ALON RETURN ALONG THE SAME ROUTE. 2207FP2207J510047976 - BABANANGO FROM BABANANGO TAXI RANK, ALON STREET,MASON STREET TO RANK AN 2207FP2206Y410047977 - BABANANGO FROM BABANANGO TAXI RANK, ALON 2207FP2206YW00047978 - BABANANGO FROM BABANANGO TAXI RANK, ALON P244/-1 TO MAHLABATHINI AND RETU 2207FP2207FQ00047979 - BABANANGO FROM BABANANGO TAXI RANK, ALON P244/-1 TO MAHLABATHINI AND RETU 2207FP12059J10047981 - BABANANGO FROM BABANANGO TAXI RANK, ALON ROUTE. 2207FP12059J10047981 - BABANANGO FROM BABANANGO ALONG R68 THRO N11 TO VOLKSRUST TO R23 ALONG FROM BABANANGO ALONG R68 THRO N11 TO VOLKSRUST TO R23 ALONG FROM BABANANGO TAXI RANK ALON GLIDE-OFF.ALTERNATIVE:11.1. N2, LE AT TEACHER CENTRE AND RETURNA	D TO NKANDLA IG R34 TO JOIN WITH P225 ALC D TO VRYHEID G P573 TO R34 NORTH, P47/1, ID RETURN ALONG THE SAME D TO MELMOTH IG P573 TO R34 SOUTH TO ME O TO MAHLABATHINI IG P573 TO R34 TO JOIN JUNC RN ALONG THE SAME ROUTE D TO NAUTHU IG ROAD P573,R34 SOUTH, P25 D TO JOHANNESBURG DUGH NQUTHU, BLOOD RIVER 123 INTO N3, BYPASS HEIDELB TE. D TO DURBAN G ROAD P573, R34 SOUTH TO FT M41,LEFT M4, PRINCE ALFF ALONG THE SAME ROUTE.11.2 ERT STREET INTO TAXI RANK.	DNG P225 TO R6 P34/3, VRYHEID ROUTE. LMOTH TAXI RA TION WITH P301 EITHER DIRECT 30 BECOMING R6 AND INTO AND ERG TO M2 TO F R66 PAST MELM RED STREET, RI N2, LEFT P445,	MOODIE STREET, RIGHT HILL STREET TAXI RANK AND RETURN 8,P226 TO ITS JUNCTION WITH P50 TO NKANDLA TAXI RANK AND PLAZA RANK STRETCH CRESCENT,MARKET STREET,TRECHT NK AND RETURN ALONG THE SAME ROUTE. INTO ULUNDI AND PROCEED ONTO P52/1 TO ITS JUNCTION WITH FROM ULUNDI OR FROM MAHLABATHINI. 88 ALONG R68 DIRECT TO NQUTHU AND RETURN ALONG THE SAME ALONG THE R34, BYPASS UTRECHT, NEWCASTLE, RIGHT INTO THE TARROW ROAD, TO BREE STREET, TO PLEIN STREET TAXI RANK OTH, ESHOWE, GINGINDLOVU ONTO THE N2, N2 TO BALLITOVILLE GHT ORDNANCE ROAD, RIGHT ALBERT STREET INTO TAXI RANK RIGHT M4 AS ABOVE.11.3. N2, LEFT N3,LEFT OLD DUTCH ROAD,

		transport Department: Transport Province of KwaZulu-Natal		GAZETTE LGKZNG34-2023-NOV REGION: ALL	
1)	Application Nun	nber: APP0165550	2)	Gazette Number: LGKZNG34-2023-NOV	
í	Applicant: NP M ID NO. 92122207 Association: ES		4)	Applicant Address: P O BOX 78 GINGINDLOVU 3800	
	Existing Licence ID NO. 63122855	e Holder: SH MDLETSHE 599083	6)	Existing Licence Holder Address: DECEASED 3800	
	Type of applicat	tion: DECEASED TRANSFER AND NEW OPERATING	8)	Operating Licence Number: 1353872	
9)	Vehicle Type: M	INIBUS	10)	1 X 15 (SEATED) + 0 (STANDING)	
11)	Region: KING C	ETSHWAYO			
12.1	22071T12059J10	052082 - ESHOWE TO JOHANNESBURG			
	PROCEED R66, SET DOWN PAS PROCEED, TURI RISSIK STREET,	SENGERS IN NEWCASTLE GO STRAIGHT TO (T-JUNCTION) T N RIGHT TO R23 HIDLERBURG PASS GREYLENSTAND AND E TURN RIGHT DEVELOUS, PROCEED TO SIZWE TAXI RANK,	TURN R URN RIG ALFOUR	34 TO VRYHEID DROP PASSENGERS, PROCEED PASS UTRECHT IGHT TO N11, VOLKSRUST TURN LEFT TO R543, STANDERTON R TURN RIGHT TO N3 FREEWAY, PROCEED AND TURN RIGHT	
12.2	22071T22027Q10	0052090 - ESHOWE TO STANGER			
	PROCEED TO N PICK UP PASSE	EW GUELDERLAND TO STANGER, TURN RIGHT TO R74, TUR NGERS, RETURN USE THE SAME AS PER FORWARD JOURN	N LEFT	WAY TO R66, TURN RIGHT PASS GINGINDLOVU, TURN RIGHT R102, TO KING SHAKA ROAD, TURN RIGHT TO KWADUKUZA TAXI RANK, DP PASSENGERS ALL THE WAY TO ESHOWE.	
12.3	22071T2206LS10	0052080 - ESHOWE TO DURBAN			
	FROM ESHOWE TAXI RANK (NO.47) MAIN ROAD TURN RIGHT TO JOHN ROASS HIGHWAY TO R66, TURN RIGHT PASS GINGINDLOVU TO DOKODWENI PLAZA, N2 FREEWAY STRAIGHT TO MVOTI PLAZA PROCEED HERE WE USE TWO WAYS (DROP PASSENGERS) FIRST WAY: TURN LEFT TO BALLITO M17 TO M4, SECOND WAY PROCEED N2 TO TONGAAT PLAZA PASS AND TURN LEFT TO M80, PASS GATEWAY TO M4 TWO WAYS COME TOGETHER TO M4 PASS VIRGINIA AIRPORT PROCEED ALONG M4.TURN RIGHT TO ARGYLE ROAD TO MNGENI ROAD TURN LEFT DROP PASSENGERS TO DURBAN STATION PROCEED MNGENI ROAD, TURN RIGHT TO LEOPARD STREET DROP PASSENGERS ALL THE WAY TO BEREA STATION AND TURN BACK TO ALICE STREET TO MNGENI ROAD TO DURBAN LONG DISTANCE TAXI RANK (NO. 35) PICK PASSENGERS.				
		AME AS PER FORWARD JOURNEY.			
12.4	FROM ESHOWE R102, TURN RIG		BE IND	HWAY TO R66, TURN RIGHT PASS GINGINDLOVU, TURN RIGHT DUSTRIAL AREA, ENTER SUNDUMBILI TOWNSHIP TUN RIGHT TO XK AND DROP PASSENGERS ALL THE WAY TO ESHOWE.	
12.5	22071T2206Y410	0052087 - ESHOWE TO MELMOTH			
	PROCEED R66,		CTORIA	T TO KANGELA STREET,TURN LEFT JOIN R66, PASS NKWALENI STREET, TO ENTER MELMOTH TOWN, TURN LEFT TO MELMOTH THE WAY TO ESHOWE.	
12.6	22071T2206YH1	0164284 - ESHOWE TO ULUNDI			
	MOUNTAIN PAS		AND GC	KANGELA STREET. TURN LEFT TO JOIN R66 TO NDUNDULU D STRAIGHT, TURN RIGHT TO PRINCESS MAGOGO STREET TO AND DROP PASSENGERS AL THE WAY TO ESHOWE.	
12.7	22071T22071P00	0052084 - ESHOWE TO GINGINDLOVU			
	GINGINDLOVU T	AXI RANK, RETURN USE THE SAME AS PER FORWARD JOU		WAY TO R66, PICK AND DROP PASSENGERS. ALL THE WAY TO DROP PASSENGERS ALL THE WAY TO ESHOWE.	
12.8	22071122071100	0052091 - ESHOWE TO MBONGOLWANE			
	LEFT TO P218, F	TAXI RANK (NO.47) TO MAIN ROAD, TURN LEFT TO OSBORN PROCEED TO MBONGOLWANE HOSPITAL AND MBONGOLWA RNEY AND DROP PASSENGERS.		, TURN RIGHT TO KANGELA STREET TO P50-1, NTUMENI, TURN LICE STATION, RETURN USING THE SAME ROUTE AS PER	
12.9	22071T22071T00	0052092 - ESHOWE TO ZIQWAQWENI			
				T TO KANGELA STREET, JOIN R66, TURN LEFT, CROSS UMLALAZI ER FORWARD JOURNEY, DROP PASSENGERS ALL THE WAY TO	
12.10	22071T22071T00	0052093 - ESHOWE TO LINDELA			
	FROM ESHOWE NKANDLA WAY, WAY TO ESHOW	TURN LEFT TO P15 LINDELA AREA, RETURN USING THE SAI	N LEFT ME ROU	TO KANGELA STREET, TO P50-1 PASS NTUMENI PROCEED P50-1 JTE AS PER FORWARD JOURNEY, DROP PASSENGERS ALL THE	
12.11	22071T22076I10	052089 - ESHOWE TO NONGOMA			
	PROCEED R66,		PROCE	IT TO KANGELA STREET, TURN LEFT JOIN R66, PASS NKWALENI ED R66, TURN RIGHT TO ULUNDI DROP SOME PASSENGERS, GO KI RANK TO R66, DROP PASSENGERS ALL THE WAY R66 TO	

		transport		GAZETTE
22		Department:		LGKZNG34-2023-NOV
		Transport		
	ANALISING MARK	Province of KwaZulu-Natal		REGION: ALL
12.12	STREET, TURN I (PICK UP PASSE OSBORN ROAD, RETURN USING	LEFT JOIN R66,PASS NKWALENI PROCEE ENGERS),RETURN USE SAME AS FORWA		T TO R68, STRAIGHT TO NKANDLA TAXI RANK ESHOWE TAXI RANK (NO.47) TO MAIN ROAD TO
	ESHOWE TO NC R66, PASS NKW SOME PASSENG THE WAY R66 TO	ALENI PROCEED R66, PROCEED R66 TO GERS, GO BACK TO R66, PROCEED TO N	.47), TURN LEFT TO OSBORNE ROAD, TURN RIG NDUNDULU MOUNTAIN, PASS MELMOTH, PROC NIGOMA TAXI RANK, RETURN FROM NONGOMA IP0000762	EED R66, TURN RIGHT TO ULUNDI DROP
	GINGINDLOVU, ¹ RIGHT TO KWAE TO ESHOWE	TURN RIGHT R102, PROCEED TO NEW G DUKUZA TAXI RANK, PICK UP PASSENGE	47) MAIN ROAD, TURN RIGHT TO JOHN ROSS HI JELDERLAND TO STANGER, TURN RIGHT TO R7 RS, RETURN USE THE SAME AS PER FORWARD	4, TURN LEFT TO KING SHAKA ROAD, TURN
	ROUTE 10. ESHOWE TO ME TO P50-1 NTUMI ROUTE AS PER ESHOWE - ZIQW		K (NO.47) TO MAIN ROAD, TURN LEFT TO OSBOF IBONGOLWANE HOSPITAL AND MBONGOLWANE IGERS	
	TURN LEFT, CRO PASSENGERS A		NO.47) TO MAIN ROAD TO OSBORN ROAD, TURI TO IZIQWAQ WENI AREA, RETURN USING THE S 0000766	
	ESHOWE TO LIN NTUMENI PROC		7) TO MAIN ROAD TO OSBORN ROAD, TURN LEF D P15 LINDELA AREA, RETURN USING THE SAMI	
12.13	22071T2207GY1	0164289 - ESHOWE TO NQUTU.		
	UMLALAZI BRID	GE AND PROCEED STRAIGHT TO PASS N 9, GO STRAIGHT AND TURN RIGHT TO PR	TURN LEFT TO OSBORNE ROAD, TURN RIGHT T KWALINI, PROCEED WITH MELMOTH ROAD TO I OCEED WITH BABANANGO ROAD, TURN LEFT T AND PICK PASSENGERS ,RETURN USING THE S	PASS MELMOTH TOWN, TURN RIGHT TO R68 O R58 DUNDEE ROAD AND GO STRAIGHT,
12.14	22071T2207J510	164287 - ESHOWE TO VRYHEID.		
	PROCEED WITH		RN ROAD. TURN RIGHT TO KANGELA STREET. RAIGHT WITH R66 BECOMING R34.TURN RIGHT JSING AS PER FORWARD JOURNEY.	
12.15	22071T2207XJ10	0052083 - ESHOWE TO EMPANGENI		
	PROCEED R66, R34 PROCEED, O.K. RANK, DRO	TURN RIGHT TO P230, TURN RIGHT TO P DROP ALL THE WAY TO EMPANGENI TOV IP PASSENGERS PICK SOME PASSENGE	, TURN RIGHT TO KANGELA STREET, TURN LEF 230 TO NQOLENI TO MHLATHUZE BRIDGE JOIN I VN MAIN ROAD, TURN LEFT TO BIYELA ROAD, TI 35, TURN BACK TO BYRNE STREET, TO BIYELA PASSENGERS ALL ALONG THE WAY R34 TO R6	R34 OR R66, PASS NKWALENI, TURN RIGHT TO URN RIGHT TO BYRNE STREET, TURN RIGHT ROAD TO EMPANGENI TAXI RANK (A.RANK),
12.16	22071T220B4E00	0164282 - ESHOWE TO MAQHWAKAZI.		
		ZI BRIDGE, TURN RIGHT TO P230 GO ST	TURN LEFT TO OSBORNE ROAD, TURN RIGHT T RAIGHT TO MAQHWAKAZI AREA, RETURN USE S	
12.17	22071T220B4F00	0164285 - ESHOWE TO NKWALINI.		
	CROSS UMLALA	TAXI RANK (NO.47) TO OLD MAIN ROAD ZI BRIDGE, PICK AND DROP ALL THE WA THE SAME AS PER FORWARD JOURNE		O KANGELA STREET. TURN LEFT TO R66
12.18	22071T220B4G0	0164288 - ESHOWE TO STILO.		
	TO P218 AND PF	ROCEED TO MBONGOLWANE HOSPITAL	I LEFT TO OSBORN ROAD ,TURN LEFT TO KANG ND MBONGOLWANE POLICE STATION, PASS M & PICK PASSENGERS AND RETURN USING THE	BONGOLWANE HOSPITAL & POLICE STATION,
12.19	22071T220B4H0	0164290 - ESHOWE TO NTUMENI		
	AND GO STRAIG	TAXI RANK(NO47) TO MAIN ROAD, TURN HT PASS MPUSHINI PARK, PROCEED TC IE ROUTE AS PER FORWARD JOURNEY	LEFT TO OSBORNE ROAD AND TURN RIGHT TO P50-1 TO NTUMENI , DROP AND PICK PASSENG) KANGELA STREET, PASS ESHOWE HOSPITAL GERS ALL WAY BACK TO ESHOWE, RETURN

		transport Department: Transport Province of KwaZulu-Natal		GAZETTE LGKZNG34-2023-NOV REGION: ALL
1)	Application Nun	nber: APP0165599	2)	Gazette Number: LGKZNG34-2023-NOV
3)	Applicant: PW k ID NO. 72101058 Association: MI		4)	Applicant Address: 2741 GCWABE ROAD TUMBLEWEED HOWICK
5)	Existing Licence ID NO. NOT APF	e Holder: NOT APPLICABLE PLICABLE	6)	3291 Existing Licence Holder Address: NOT APPLICABLE
7)	Type of applicat	tion: NEW OPERATING LICENCE	8)	Operating Licence Number: NOTAVAILABLE
9)	Vehicle Type: M		0) 10)	1 X 15 (SEATED) + 0 (STANDING)
11)	Region: UMGUN		,	
12.1	22068322068T10	0051237 - MPOPHOMENI TO PIETERMARITZBURG		
				INTO (R617) BOSTON ROAD AND THEN PROCEED TILL TURN (2) TO MASUKWANE TAXI RANK IN PIETERMARITZBURG.
	TILL HOWICK AN			FT TO JOIN (N3) FREEWAY (WEST BOUND) AND THEN PROCEED 617) BOSTON ROAD AND THEN OPERATE AS PER FORWARD
	BOSHOFF STRE	D FROM PICKING UP ON FORWARD ROUTE BETWEEN ET, ONLY PICK UP MPOPHOMENI AND INTENDED PAS ASSENGERS TO BE DROPPED OFF ALONG THE ROUT	SENGERS ON	I ROAD AND CHURCH STREET, BUT AT SELGRO CENTRE ALONG LY AND CONVEY THEM TO MASUKWANE TAXI RANK FREE OF HE TAXI STOPS DESIGNATED BY THE MUNICIPALITY.
12.2	22068A22068300	0051236 - HOWICK TO MPOPHOMENI		
	PASS THE FOLL ROAD, TURN RIG STORES, TUMBI CHRIS HANI HIG PASS MPOPHON	OWING LOCATIONS SARMCOL, MIDLANDS HOSPITAL GHT AT TRAFFIC LIGHTS AT MERRIVALE SHELL SERVI LE ROAD, EMAKANINI, N.P.B. AND THEN TURN RIGHT I HWAY THEN TURN LEFT INTO MHLONGO ROAD AT ST	(ENKAMBINI), ICE STATION, T NTO MANDELA T. ANNE TRANS TILL PASS TRAI	ARD STREET, TURN RIGHT INTO R103 MAIN STREET AND THEN GREENFIELD, ESOKENI AND THEN PROCEED INTO ZEEDERBERG IURN RIGHT INTO R617 BOSTON ROAD AND THEN PASS SATAN A HIGHWAY, TURN RIGHT INTO TAMBO ROAD, TURN LEFT INTO SITS TAXI RANK, TURN RIGHT INTO MANDELA HIGHWAY THEN NSITS TAXI RANK AT ANGLICAN CHURCH THEN PROCEED TO
	RANK AND EMH THEN TURN LEF STREET AND TH LEFT INTO GRE INTO MARE STR	LANGENI THEN TURN RIGHT INTO (R617) BOSTON RO TT INTO MORLING STREET, TURN RIGHT INTO SOMME IEN TURN LEFT INTO MAIN STREET PASS HALFWAY T ENDALE SHOPPING CENTRE AND THEN RETURN ALOI	AD AND THEN STREET TAXI OYOTA, MINI M NG MAIN STRE	ERATE ALONG MANDELA HIGHWAY TILL PASS MPOPHOMENI TAXI FOLLOW FORWARD ROUTE TILL CROSS UMNGENI BRIDGE AND RANK THEN PROCEED STRAIGHT CROSS HARVARD STREET, BELL IARKET, ROMAN CATHOLIC CHURCH, SUNFIELD AND THEN TURN IET TILL TURN LEFT INTO GUSH AVE AT MINI MARKET, TURN RIGHT D MAIN STREET AND TURN RIGHT INTO MORLING STREET AND
12.3	22068A22068G0	0051239 - HOWICK TO MOUNT WEST.		
	FROM BELL STF		T AND THEN C	PPERATE AS PER FORWARD ROUTE BACK TO MOUNT WEST BP
	ARLINGTON SAV LODGE, MULBEI (R103) MAIN STR	WMILL, AND THEN PROCEED INTO (P165) CURRY POS RRY HILL GUEST HOUSE, FAIR FIELD TURN OFF, OLD	T ROAD PASS HALLIWEL HOT	5) AND THEN PASS THE FOLLOWING LOCATIONS: GREEN FARM, BALGOWAN TURN OFF CURRY'S POST STORE, CURRY'S POST FEL, GROUNDCOVER, D369, D287 AND THEN TURN LEFT INTO LEFT INTO BELL STREET LEADING TO BELL STREET TAXI RANK
		CTION FROM PICKING UP AND SETTING DOWN ON FO E ROUTE ONLY AT TAXI STOPS DESIGNATED BY THE N		ETURN JOURNEY, BUT PASSENGERS TO BE PICKED UP DROPPED
12.4	22068A22068T10	0051238 - HOWICK TO HILTON COLLEGE		
	ROUTE (2) TILL			, TURN RIGHT INTO (R103) MAIN STREET AND THEN OPERATE AS AND TURN LEFT INTO (M80) HILTON AVENUE PASS HILTON
	LEFT TO JOIN (N ZEERDERBERG	N3) FREEWAY (WEST BOUND) AND THE PROCEED TILL	HOWICK AND E TILL CROSS	E TILL TURN RIGHT INTO (R103) OLD HOWICK ROAD AND TURN) UNDERBERG OFF RAMP AT THE STOP SIGN TURN RIGHT INTO UMNGENI BRIDGE AND TURN LEFT INTO MORLING STREET, TURN ITE OF (1.1) TO THE AFFECTED AREAS
12.5	22068A22068A00	0051242 - HOWICK TO DARGLE OLD POLICE STATION	:	
		STREET TAXI RANK PROCEED STRAIGHT CROSS BELL ROUTE BACK TO DARGLE OLD POLICE STATION (KAN		TURN LEFT INTO (R103) MAIN STREET AND THEN OPERATE AS
	ENTRANCE TO (AND THEN TUR AND TURN LEFT	(D666), FINCHLY NURSEY, SALGADES FARM, (D17), DA N RIGHT INTO (R103) PASS LIONS RIVER CATTLE SALE	RGLE SUPPLY YARD, THOK ALLET LINK, LE	RGLE ROAD AND THEN PASS THE FOLLOWING LOCATIONS: STORE, LIONS RIVER POLO GROUND, HEBRON HAVEN TURN OFF INS STORE, LIONS RIVER CEMENTERY, MANDELA MANUMENT MAC TIMBERS, SUNFIELD, ROMAN CATHOLIC CHURCH, MINI OCEED TO SOMME TAXI RANK.

	transport Department: Transport Province of KwaZulu-Natal		GAZETTE LGKZNG34-2023-NOV REGION: ALL	
1)	Application Number: APP0165680	2)	Gazette Number: LGKZNG34-2023-NOV	
3)	Applicant: NGCOBO MM ID NO. 6903105653082 Association: IMBALI 18,BB,& 14 TAXI ASSOCIATION	4)	Applicant Address: SHOP NO 5 FRASER LANE PIETERMARITZBURG 3201	
5)	Existing Licence Holder: NOT APPLICABLE ID NO. NOT APPLICABLE	6)	Existing Licence Holder Address: NOT APPLICABLE	
7)	Type of application: NEW OPERATING LICENCE	8)	Operating Licence Number: NOTAVAILABLE	
9)	Vehicle Type: MINIBUS	10)	1 X 15 (SEATED) + 0 (STANDING)	
11)	Region: UMGUNGUNDLOVU	-		
	 22069J238QHB00049432 - IMBALI UNIT BB TO SLATTER STREET PMB FROM TAXI RANK AT UNIT BB ALONG N1 ROAD, INTO N10 ROAD, INTO WILLOWFONTEIN ROAD, INTO FJ SITHOLE ROAD, LEFT INTO SUTHERLAND ROAD, RIGHT INTO EDENDALE ROAD, RIGHT INTO LONGMARKET STREET, (JABU NDLOVU STREET), LEFT INTO RETIEF STREET, LEFT INTO PIETERMARITZ STREET TO DESTINATION AT SLATTER STREET TAXI RANK PIETERMARITZBURG. RETURN. FROM SLATTER STREET TAXI RANK INTO PIETERMARITZ STREET TO WEST STREET TAXI RANK, RIGHT INTO LOOP STREET, INTO EDENDALE ROAD, LEFT INTO SUTHERLAND, RIGHT INTO FJ SITHOLE INTO WILLOWFONTEIN ROAD TO N10 INTO TAXI RANK AT UNIT BB. RESTRICTION NO PICKING UP AND DROPPING OFF ON ROUTE BETWEEN UNIT BB AND RANK IN PIETERMARITZBURG CENTRAL. 			
12.2	22069J238QHB00049433 - IMBALI UNIT 18 TO SLATTER STREET PMB FROM RANK AT IMBALI UNIT 18 ALONG ROAD T3 INTO WILLOWFONT ALONG N1 ROAD, INTO N10 ROAD, INTO WILLOWFONTEIN ROAD,INT ROAD, RIGHT INTO LONGMARKET STREET, (JABU NDLOVU STREET) STREET RANK PIETERMARITZBURG. RETURN FROM SLATTER STREET RANK INTO PIETERMARITZ STREET TO WE EDENDALE ROAD LEFT INTO SUTHERLAND, RIGHT INTO FJ SITHOLI RESTRICTION SAME RESTRICTION AS IN ROUTE 1.	O FJ SITHOLE F , LEFT INTO RE ST STREET RAM	ROAD, LEFT INTO SUTHERLAND ROAD, RIGHT INTO EDENDALE TIEF STREET, LEFT INTO PIETERMARITZ STREET TO SLATTER NK, INTO WEST STREET, RIGHT INTO LOOP STREET, INTO	

		transport		GAZETTE	
9		Department: Transport		LGKZNG34-2023-NOV	
4	State State	Province of KwaZulu-Natal		REGION: ALL	
1)	Application Nun	nber: APP0165847	2)	Gazette Number: LGKZNG34-2023-NOV	
3)	Applicant: RT G ID NO. 54092757 Association: BA		4)	Applicant Address: P.O BOX 1850 MARGATE	
5)	Existing Licence ID NO. NOT APF	e Holder: NOT APPLICABLE PLICABLE	6)	4270 Existing Licence Holder Address: NOT APPLICABLE	
7)	Type of applicat	ion: NEW OPERATING LICENCE	8)	Operating Licence Number: LGKZN1003001234	
9)	Vehicle Type: M	INIBUS	10)	1 X 15 (SEATED) + 0 (STANDING)	
11)	Region: UGU-O	GWINI			
12.1	2206FG2206EZ0	0055162 - MARGATE TO PORT EDWARD			
	ROAD, PROCEEL EDWARD, PICK U THE R620 TOWA	E TAXI RANK TURN LEFT TO MARINE DRIVE,PICK UP AT VILL) WITH TOLL THROUGH SOUTHBHROOM,PICK UP AND DROF JP AND DROPOFF AT SAN LAMEER,PROCEED ON THE R620 RDS MUNSTER,PICK UP AND DROP OFF AT MUNSTER,PROC R620 TOWARDS PORT EDWARDS SAME ROUTE BACK TO MA	OFF SO TOWARI	OUTHBROOM, PROCEED ALONG R620 TOWARDS PORT DS TRAFALGAR, PICK AND DROP OFF AT TRAFALGAR PROCEED ON	
12.2	2206FG2206FK0	0055163 - 2. PORT EDWARD /IZINGOLWENI/BRAEMER/MARG/	ATE RO	JTE.	
	IZINGOLWENI, T ROAD- ENKOME PROCEED TO B/	NI TOWARDS NZIMANDE, PROCEED ALONG PASS ENTABEN	NKONE I SCHOO NRD PRO	I STORE-DROP OFF AND PICK UP, PROCEED ALONG GRAVEL	
12.3	PORT EDWARD GCILIMA AND TO STORE D1095 G LEFT TO D1092	DWARDS MARGATE TAXI RANK PROCEED WITH GRAVEL RO. RAVEL XOLO SERVICE GRAVEL ROAD PROCEED ALONG TO	AD -PEN WARDS	IZINGOLWENI TAR ROAD, TURN RIGHT PENDUKA TOWARDS DUKA MANZAMHLOPHE GRAVEL ROAD PROCEED PASS JABULANI GDILIMA, KWAMKHIZA STORE - DROP OFF AND PICK UP TURN RIGHT - OKHUSHWINI GRAVEL ROAD - THOKOTHE ROAD - SERVICE	
12.4	2206EV2206EZ0	0055166 - GCILIMA TO MARGATE			
	ZONE, TURN RIC D203, TURN LEF	GHT D203 - BHODISA, STOP AT MHLABULUNGILE SCHOOL, TI	HANDO	IBAMBI HIGH SCHOOL PICK UP AND DROP OFF, MQADI STOPPING (UHLE / SHAKA STORE DROP OFF AND PICK UP PROCEED ALONG FURN RIGHT AT ALFORD AVENUE, TURN LEFT IN MARINE DRIVE,	
12.5	FROM MARGATE SOUTHBROOM, AT GCILIMA PHA	TURN RIGHT INTO BUSHY VALE NO.1 PROCEED ON GRAVEL ATHWA HIGH SCHOOL, TURN ON THE R102MARINA BEACH, P KE RAMSGATE TURN OFF ON TOLL ROAD, TURN RIGHT AT A	ROAD	61 TOWARDS RAMSGATE, USE OLD RAMSGATE ROAD - ROAD AT COME OUT AT BUSHY VALE NO.3 D337 - MARINA BEACH, PICK UP 0 DROP OFF ZONE AT SOUTHBROOM, TURN LEFT ON THE R102 TO AVENUE, TURN LEFT IN R61 MARINE DRIVE TURN RIGHT INTO	
12.6	2206EZ22067A00	0055168 - MVUSHINI TO MARGATE			
	MVUSHINI ROUTE TURN LEFT INTO MARINE DRIVE, PROCEED STRAIGHT INTO MARINE DRIVE, TURN RIGHT INTO FASCADALE ROAD TURN RIGHT INTO GRAVEL ROAD - OATSLANDS - TOWARDS GAMALAKHE, TURN RIGHT INTO D1097,TURN LEFT INTO D1091 AT BUNGANI STORE PROCEED STRAIGHT INTO GRAVEL ROAD, PICK UP AND DROP OFF AT THE STAR POINTS RANK, MVUTSHINI STOP - OFF AND PICK UP, WILTON ROAD - PROCEED LEFT STOP AT MBHELE STOP - PICK UP AND DROP OFF POINTS, TURN RIGHT MANKUTSHANE ROAD GRAVEL, TURN AROUND AT MANKUTSHANE RANK SAME ROUTE BACK TO MARGATE.				
12.7	2206FG21008S1	0055171 - PORT EDWARD TO PORT SHEPSTONE			
	FROM TAXI RANK TURN RIGHT IN MARINE DRIVE - R61, PROCEED WITH MARINE DRIVE TOWARDS SHELLEY BEACH, MANABA PICK UP ON MARINE DRIVE - GOLDEN MOON, DROP OFF IN MARINE DRIVE - UVONGO BUS STOP UVONGO - MARINE DRIVE PICK UP AND DROP OFF AT ST. MICHAEL-ON- SEA PROCEED MARINE DRIVE R61 TOWARDS SHELLY BEACH, STOP AT ABRIE SPIES MARINE DRIVE AT PICK UP AND DROP OFF ZONE PROCEED WITH MARINE DRIVE, STOP AND PICK UP IN MARINE DRIVE (OLD DRIVE-IN), PROCEED WITH MARINE DRIVE-PICK UP AND DROP OFF AT OLD MCDONALDS FARM, STOP AND DROP OFF AT PORT SHEPSTONE TECHNIKON PROCEED WITH THE R61 - TURN RIGHT AT QUARRY ROAD INTERSECTION, TURN LEFT IN BAZELY ROAD, TURN LEFT IN CONNER STREET, TURN RIGHT IN DENNIS SHEPSTONE, TURN LEFT IN RYDER STREET ACROSS NELSON MANDELA DRIVE INTO PORT SHEPSTONE TAXI RANK SAME ROUTE BACK.				
12.8	2206FG2206LS1	0055170 - 8. LAMONT ROUTE - MARGATE.			
	PICK AND DROP STOP - STOP OF	P OFF,MTHOMBOTHI SCHOOL STOPPING ZONE PROCEED AL FF AND PICK UP - DIP TANK, TURN OFF TO SERVICE ROAD N	ONG TO QMWEN	H SCHOOL PROCEED ALONG D1091 GRAVEL ROAD, DLAMINI STOP LUDIMOLA CLINIC – PICK AND DROP OFF ZONE, LAMONG BIG IABALA, TURN RIGHT TOWARDS SUNDUZA ROAD PROCEED IK USE THE SAME ROUTE BACK TO MARGATE TAXI RANK AND	

	transport Department: Transport Province of KwaZulu-Natal		GAZETTE LGKZNG34-2023-NOV REGION: ALL
1)	Application Number: APP0165850	2)	Gazette Number: LGKZNG34-2023-NOV
3)	Applicant: NA NGCOBO ID NO. 5404045254082 Association: IZINGOLWENI TAXI OWNERS ASSOCIATION	4)	Applicant Address: BOX 155 IZINGOLWENI 4260
5)	Existing Licence Holder: NOT APPLICABLE ID NO. NOT APPLICABLE	6)	Existing Licence Holder Address: NOT APPLICABLE
7)	Type of application: NEW OPERATING LICENCE	8)	Operating Licence Number: LGKZN1003001246
9)	Vehicle Type: MINIBUS	10)	1 X 15 (SEATED) + 0 (STANDING)
11)	Region: UGU-OGWINI		
12.1	I 21008S21008S00050687 - IZINGOLWENI TO EDEN STORE FROM IZINGOLWENI TAXI RANK TAKE P284 TO EDEN STORE APPROVED TAX REVERSE.	I RANI	K. OFFLOAD, LOAD AND RETURN ALONG THE FORWARD ROUTE IN
12.2	2 21008S2100HE10050765 - IZINGOLWENI TO PORT SHEPSTONE TAXI RANK. FROM IZINGOLWENI TAXI RANK TAKE P284, THEN TURN LEFT TO N2-22 STRA THE SAME ROUTE.	IGHT	THROUGH TO PORT SHEPSTONE TAXI RANK AND RETURN ALONG
12.3	3 22064C2206LS10050681 - IZINGOLWENI TO CHIBINI FROM APPROVED TAXI RANK IN IZINGOLWENI TURN RIGHT INTO P284,INTO I RETURN ALONG THE FORWARD ROUTE IN REVERSE.	N2,TUF	RN LEFT INTO P58, TO CHIBINI TAXI RANK. OFF LOAD, LOAD AND
12.4	21008S21004R10050684 - IZINGOLWENI TO DURBAN FROM APPROVED TAXI RANK IN IZINGOLWENI, TURN LEFT INTO N2-22, AND RANK. OFFLOAD, LOAD AND RETURN ALONG THE FORWARD ROUTE IN REVE	TURN ERSE.	LEFT INTO M4. PROCEED ALONG M4 TO DURBAN APPROVED TAXI
12.5	21008S21008S00050709 - IZINGOLWENI RURAL TO HARDING FROM IZINGOLWENI TAXI RANK TURN LEFT TO N2-22.PROCEED ALONG N2-22 FORWARD ROUTE IN REVERSE.	2 INTC) HARDING TAXI RANK.OFFLOAD, LOAD AND RETURN ALONG THE
12.6	21008S21008S00050719 - IZINGOLWENI TO MARGATE FROM IZINGOLWENI TAXI RANK TAKE P284 AND TURN LEFT TO P732 AND ST ROUTE.	RAIGH	IT TO MARGATE TAXI RANK AND RETURN ALONG THE SAME

		transport Department: Transport Province of KwaZulu-Natal		GAZETTE LGKZNG34-2023-NOV REGION: ALL
1)	Application Nur	nber: APP0165857	2)	Gazette Number: LGKZNG34-2023-NOV
3)	Applicant: W TA ID NO. 4603085 Association: MI		4)	Applicant Address: PO BOX 864 HOWICK
5)	Existing Licenc ID NO. NOT APP	e Holder: NOT APPLICABLE PLICABLE	6)	3290 Existing Licence Holder Address: NOT APPLICABLE
7)	Type of application	tion: NEW OPERATING LICENCE	8)	Operating Licence Number: NOTAVAILABLE
9)	Vehicle Type: N		10)	1 X 15 (SEATED) + 0 (STANDING)
11)	Region: UMGUN		,	
12.1	22068322068T10	0051237 - MPOPHOMENI TO PIETERMARITZBURG		
		MENI TAXI RANK PROCEED INTO MANDELA HIGHWAY, TU (N3) FREEWAY (EAST BOUND) AND THEN OPERATE AS PE		INTO (R617) BOSTON ROAD AND THEN PROCEED TILL TURN (2) TO MASUKWANE TAXI RANK IN PIETERMARITZBURG.
	TILL HOWICK AN			FT TO JOIN (N3) FREEWAY (WEST BOUND) AND THEN PROCEED 617) BOSTON ROAD AND THEN OPERATE AS PER FORWARD
	BOSHOFF STRE		IGERS ON	I ROAD AND CHURCH STREET, BUT AT SELGRO CENTRE ALONG LY AND CONVEY THEM TO MASUKWANE TAXI RANK FREE OF HE TAXI STOPS DESIGNATED BY THE MUNICIPALITY.
12.2	22068A22068300	0051236 - HOWICK TO MPOPHOMENI		
	PASS THE FOLL ROAD, TURN RI STORES, TUMB CHRIS HANI HIG PASS MPOPHOI	OWING LOCATIONS SARNCOL, MIDLANDS HOSPITAL (EN GHT AT TRAFFIC LIGHTS AT MERRIVALE SHELL SERVICE 3 LE ROAD, EMAKANINI, N.P.B. AND THEN TURN RIGHT INTC SHWAY THEN TURN LEFT INTO MHLONGO ROAD AT ST. AN	KAMBINI), STATION, MANDEL/ INE TRANS PASS TRA	ARD STREET, TURN RIGHT INTO R103 MAIN STREET AND THEN GREENFIELD, ESOKENI AND THEN PROCEED INTO ZEEDERBERG TURN RIGHT INTO R17 BOSTON ROAD AND THEN PASS SATAN A HIGHWAY, TURN RIGHT INTO TAMBO ROAD, TURN LEFT INTO SITS TAXI RANK, TURN RIGHT INTO MANDELA HIGHWAY THEN NSITS TAXI RANK AT ANGLICAN CHURCH THEN PROCEED TO
	RANK AND EMH THEN TURN LEF STREET AND TH LEFT INTO GRE INTO MARE STF	LANGENI THEN TURN RIGHT INTO (R617) BOSTON ROAD / TT INTO MORLING STREET, TURN RIGHT INTO SOMME STF IEN TURN LEFT INTO MAIN STREET PASS HALFWAY TOYC ENDALE SHOPPING CENTRE AND THEN RETURN ALONG N	AND THEN REET TAXI DTA, MINI M MAIN STRE	ERATE ALONG MANDELA HIGHWAY TILL PASS MPOPHOMENI TAXI FOLLOW FORWARD ROUTE TILL CROSS UMNGENI BRIDGE AND RANK THEN PROCEED STRAIGHT CROSS HARVARD STREET, BELL MARKET, ROMAN CATHOLIC CHURCH, SUNFIELD AND THEN TURN TILL TURN LEFT INTO GUSH AVE AT MINI MARKET, TURN RIGHT O MAIN STREET AND TURN RIGHT INTO MORLING STREET AND
12.3		0051239 - HOWICK TO MOUNT WEST.		
	FROM BELL STR		ND THEN C	PPERATE AS PER FORWARD ROUTE BACK TO MOUNT WEST BP
	ARLINGTON SA LODGE, MULBE (R103) MAIN STI	WMILL, AND THEN PROCEED INTO (P165) CURRY POST RC RRY HILL GUEST HOUSE, FAIR FIELD TURN OFF, OLD HAL	DAD PASS	55) AND THEN PASS THE FOLLOWING LOCATIONS: GREEN FARM, BALGOWAN TURN OFF CURRY'S POST STORE, CURRY'S POST TEL, GROUNDCOVER, D369, D287 AND THEN TURN LEFT INTO LEFT INTO BELL STREET LEADING TO BELL STREET TAXI RANK
		CTION FROM PICKING UP AND SETTING DOWN ON FORWA E ROUTE ONLY AT TAXI STOPS DESIGNATED BY THE MUN		ETURN JOURNEY, BUT PASSENGERS TO BE PICKED UP DROPPED
12.4	22068A22068T10	0051238 - HOWICK TO HILTON COLLEGE		
	ROUTE (2) TILL			T, TURN RIGHT INTO (R103) MAIN STREET AND THEN OPERATE AS AND TURN LEFT INTO (M80) HILTON AVENUE PASS HILTON
	LEFT TO JOIN (N ZEERDERBERG	N3) FREEWAY (WEST BOUND) AND THE PROCEED TILL HO	WICK ANI	E TILL TURN RIGHT INTO (R103) OLD HOWICK ROAD AND TURN) UNDERBERG OFF RAMP AT THE STOP SIGN TURN RIGHT INTO UMNGENI BRIDGE AND TURN LEFT INTO MORLING STREET, TURN JTE OF (1.1) TO THE AFFECTED AREAS
12.5	22068A22068A0	0051242 - HOWICK TO DARGLE OLD POLICE STATION:		
		STREET TAXI RANK PROCEED STRAIGHT CROSS BELL STR ROUTE BACK TO DARGLE OLD POLICE STATION (KAMU).	REET AND	TURN LEFT INTO (R103) MAIN STREET AND THEN OPERATE AS
	ENTRANCE TO AND THEN TUR AND TURN LEFT	(D666), FINCHLY NURSEY, SALGADES FARM, (D17), DARGL N RIGHT INTO (R103) PASS LIONS RIVER CATTLE SALE YA	È SUPPLY RD, THOK ET LINK, LE	RGLE ROAD AND THEN PASS THE FOLLOWING LOCATIONS: STORE, LIONS RIVER POLO GROUND, HEBRON HAVEN TURN OFF ANS STORE, LIONS RIVER CEMENTERY, MANDELA MANUMENT MAC TIMBERS, SUNFIELD, ROMAN CATHOLIC CHURCH, MINI OCEED TO SOMME TAXI RANK.

		transport		GAZETTE
9		Department: Transport		LGKZNG34-2023-NOV
~	AND AND A SUCH	Province of KwaZulu-Natal		REGION: ALL
1)	Application Nun	iber: APP0165886	2)	Gazette Number: LGKZNG34-2023-NOV
3)	Applicant: SC N ID NO. 75051853 Association: ZA		4)	Applicant Address: PO BOX 18021 GAMALAKHE 4249
5)	Existing Licence ID NO. NOT APP	Benote Holder: NOT APPLICABLE	6)	Existing Licence Holder Address: NOT APPLICABLE
7)	Type of applicat	ion: NEW OPERATING LICENCE	8)	Operating Licence Number: LGKZN1003001243
9)	Vehicle Type: M		10)	1 X 15 (SEATED) + 0 (STANDING)
11)	Region: UGU-O			
12.1	PASSENGERS E		WITH THE P	ROVINCE OF KZN ONLY. NO PICKING UP OR SETTING DOWN OF
12.2	22067A22067A00051981 - PORT SHEPSTONE TO MBOTSHE			
		EPSTONE APPROVED TAXI RANK INTO RYDER STREET REA. OFF LOAD AND RETURN ALONG FORWARD ROUTE		FINTO PORT SHEPSTONE OLD MAIN ROAD CR 107 AND PROCEED E.
12.3	22067A22067A00	051983 - PORT SHEPSTONE TO MGANKA		
	FROM PORT SHI ALONG R107 AN REVERSE.	EPSTONE APPROVED TAXI RANK INTO RYDER STREET D PASS BHOBHOYI TURN LEFT INTO D1014 AND PROCE	TURN RIGH ED TO MGA	TINTO PORT SHEPSTONE OLD MAIN ROAD CR 107 PROCEED NKA. OFF LOAD, LOAD AND RETURN ALONG FORWARD ROUTE IN
12.4	KZPRERC271706	62 - MURCHISON (REHOBOTH) TO PORT SHEPSTONE		
	REHOBOTH AND RETURN BACK INTO MAIN HARDING ROAD PROCEED TO MARBURG AND TURN LEFT INTO NELSON MANDELA DRIVE PICK AND DROP ALONG THE WAY TURN RIGHT INTO RYDER STREET ANOTHER RIGHT INTO DENNIS SHEPSTONE ROAD AND LEFT INTO CORNER STREET PROCEED AND TURN PROCEED TO PASS MARBURG AND TURN LEFT INTO NELSON MANDELA DRIVE PICK AND DROP ALONG THE WAY TURN RIGHT INTO RYDER STREET ANOTHER RIGHT INTO DENNIS SHEPSTONE ROAD AND LEFT INTO CORNER STREET PROCEED AND TURN RIGHT INTO BAZLEY CROSS R102 AND TURN LEFT INTO SINCLAIR ROAD PICK AND DROP INTO ORIBI PLAZA THEN PROCEED INTO AIKEN STREET TURN LEFT ON NELSON MANDELA DRIVE THEN RIGHT INTO RYDER STREET PROCEED INTO PORT SHEPSTONE TAXI RANK AND RETURN BACK USING THE SAME ROUTES AS DESCRIBED.			
12.5		1 - MURCHISON (ORIBI FLATS) TO PORT SHEPSTONE		
		ON TAXI RANK TURN LEFT INTO MAIN HARDING ROAD A JRN AND TURN LEFT INTO MAIN HARDING ROAD PROCE		EFT INTO P262 ORIBI FLATS PICK AND DROP PROCEED TO IDWALA BURG TURN LEFT TO NELSON MANDELA DRIVE.
12.6	KZPRERC271716	60 - MURCHISON (MADAKANE) TO PORT SHEPSTONE		
	WAY AND RETUR DRIVE PICK AND STREET PROCE PROCEED INTO	RN BACK INTO HARDING MAIN ROAD TURN RIGHT PROC DROP ALONG THE WAY TURN RIGHT INTO RYDER STR ED AND TURN RIGHT INTO BAZLEY CROSS R102 AND TU	CEED INTO N REET ANOTH JRN LEFT IN	INTO D1098 INTO MADAKANE AREA PICK AND DROP ALONG THE MARBURG PICK AND DROP. TURN LEFT INTO NELSON MANDELA ER RIGHT INTO DENNIS SHEPSTONE ROAD LEFT INTO CORNER TO SINCLAIR ROAD PICK AND DROP INTO ORIBI PLAZA THEN HT IN RYDER STREET PROCEED INTO PORT SHEPSTONE TAXI
12.7	KZPRERC271720	99 - MURCHISON (JESUS) TO PORT SHEPSTONE		
	AND DROP INTO PICK AND DROP STREET PROCE PROCEED INTO	SASTI ROAD AND TURN LEFT INTO DAIRY ROAD CROSS ALONG THE WAY TURN RIGHT INTO RYDER STREET AN ED AND TURN RIGHT INTO BAZLEY CROSS R102 AND TU	S P464 INTC NOTHER RIG JRN LEFT IN	EFT INTO KWANGWABE PROCEEDING INTO JESUS LOCATION PICK PROTEA ROAD THEN TURN LEFT INTO NELSON MANDELA DRIVE IHT INTO DENNIS SHEPSTONE ROAD AND LEFT INTO CORNER TO SINCLAIR ROAD PICK AND DROP INTO ORIBI PLAZA THEN HT INTO RYDER STREET PROCEED INTO PORT SHEPSTONE TAXI
12.8	KZPRERC271725	8 - MURCHISON TO (MBOTSHA) TO PORT SHEPSTONE	(ALTERNATI	VE)
	PASSING MGAN DROP ALONG TH PROCEED AND INTO AIKEN STR	KA AND TURN BACK INTO MAIN HARDING ROAD PROCE HE WAY TURN RIGHT INTO RYDER STREET ANOTHER RI FURN RIGHT INTO BAZLEY CROSS R102 AND TURN LEFT	ED INTO MA IGHT INTO E I INTO SINC	IGHT INTO D1014 PICK AND DROP PROCEED INTO MBOTSHA RBURG TURN LEFT INTO NELSON MANDELA DRIVE AND PICK AND IENNIS SHEPSTONE ROAD AND LEFT INTO CORNER STREET LAIR ROAD PICK AND DROP INTO ORIBI PLAZA THEN PROCEED /DER STREET PROCEED INTO PORT SHEPSTONE TAXI RANK AND
12.9		7 - MURCHISON TO IZINGOLWENI		
				ONG MAIN HARDING ROAD DROP ALONG THE WAY TURN LEFT NO PASSENGER USING THE SAME ROUTES AS DESCRIBED.
12.10		6 - MURCHISON TO PORT SHEPSTONE		
	MASHEMBENI, G MANDELA DRIVE INTO CORNER S PLAZA THEN PR	ANYAZA, NDUNENI, NOBAMBA, JOJI, ABC, NGWABE, NY E PICK AND DROP ALONG THE WAY TURN RIGHT INTO F TREET PROCEED AND TURN RIGHT INTO BAZLEY CROS OCEED INTO AIKEN STREET TURN LEFT ON NELSON M/ JRN BACK USING THE SAME ROUTES AS DESCRIBED	ENYEZI, ME RYDER STRE SS R102 ANI	ROP MAVESHE, CROSS ROADS, NKONKA, KWASTHOLE, KING, RLEWOOD, MARBURG PROCEED ALONG TURN LEFT INTO NELSON ET ANOTHER RIGHT INTO DENNIS SHEPSTONE ROAD AND LEFT D TURN LEFT INTO SINCLAIR ROAD PICK AND DROP INTO ORIBI VE THEN RIGHT INTO RYDER STREET PORT SHEPSTONE TAXI



transport

Department: Transport **Province of KwaZulu-Natal**

GAZETTE LGKZNG34-2023-NOV REGION: ALL

12.11 KZPRERC2717405 - MURCHISON (ILLOVO MILLS) TO PORT SHEPSTONE

 FROM MURCHISON TAXI RANK LEFT INTO MAIN HARDING ROAD PROCEED INTO MARBURG PICK AND DROP TURN LEFT INTO LEFT INTO P464

 PROCEED INTO ILLOVO MILLS AND TURN LEFT INTO PELICAN ROAD AND TURN RIGHT INTO ALBERSVILLE ROAD AND LEFT INTO MEMORIAL ROAD

 PROCEED INTO REYNOLDS STREET AND TURN RIGHT INTO NELSON MANDELA DRIVE PICK AND DROP ALONG THE WAY TURN RIGHT INTO RYDER

 STREET ANOTHER RIGHT INTO DENNIS SHEPSTONE ROAD AND LEFT INTO CORNER STREET PROCEED AND TURN RIGHT INTO BAZLEY CROSS R102

 AND TURN LEFT INTO SINCLAIR ROAD PICK AND DROP INTO ORIBI PLAZA THEN PROCEED INTO AIKEN STREET TURN LEFT INTO -NELSON MANDELA DRIVE THEN RIGHT INTO RYDER

 STREED

 12.12

 KZPRERC2717454 - MURCHISON (MKHOLOMBE) TO PORT SHEPSTONE

 FROM MURCHISON TAXI RANK TURN LEFT INTO MAIN HARDING ROAD AND TURN LEFT INTO MKHOLOMBE RETURN BACK USING THE SAME ROUTES AS DESCRIBED.

 12.12

 KZPRERC2717454 - MURCHISON (MKHOLOMBE) TO PORT SHEPSTONE

 FROM MURCHISON TAXI RANK TURN LEFT INTO MAIN HARDING ROAD AND TURN LEFT INTO MKHOLOMBE RETURN BACK INTO CROSS MAIN HARDING ROAD AND TURN RIGHT INTO RYDER STREET ANOTHER RIGHT INTO DENSIS

 SHEPSTONE ROAD AND LEFT INTO CORNER STREET PROCEED AND TURN RIGHT INTO BYDER STREET ANOTHER RIGHT INTO DENNIS

 SHEPSTONE ROAD AND LEFT INTO CORNER STREET PROCEED AND TURN RIGHT INTO BAZLEY CROSS R102 AND TURN LEFT INTO DENNIS

 SHEPSTONE ROAD AND LEFT INTO CORNER STREET PROCEED AND TURN RIGHT INTO BAZLEY CROSS R102 AND TURN LEFT INTO SINCLAIR ROAD

 PICK AND DROP INTO ORIBI PLAZA THEN PROCEED INTO AIKEN STREET TURN

		transport Department: Transport Province of KwaZulu-Natal		GAZETTE LGKZNG34-2023-NOV REGION: ALL
1)	Application Nun	nber: APP0159107	2)	Gazette Number: LGKZNG34-2023-NOV
3)	Applicant: JT MI ID NO. 65060954 Association: NC	73088	4)	Applicant Address: P O BOX 3445 MTUBATUBA 3935
5)	Existing Licence ID NO. NOT APP	• Holder: NOT APPLICABLE LICABLE	6)	Existing Licence Holder Address: NOT APPLICABLE
7)	Type of applicat	ion: NEW OPERATING LICENCE	8)	Operating Licence Number: NOTAVAILABLE
9)	Vehicle Type: M	ETERED TAXI	10)	1 X 0-8 (SEATED) + 0 (STANDING)
11)	Region: UMKHA	NYAKUDE		
12.1	KZPRERC294216 AND RETURN.	8 - FROM MTUBATUBA IN LOT 195 JOHN ROSS H	IGHWAY, MTUBA H	ARDWARE TO DIFFERENT DESTINATIONS WITHIN 50KM RADUIS

		transport			GAZETTE
23		Department:			
1		Transport			LGKZNG34-2023-NOV
	AND	Province of KwaZulu-Natal			REGION: ALL
1)	Application Nun	iber: APP0165921	2)		Gazette Number: LGKZNG34-2023-NOV
1	Applicant: VP K		4)		Applicant Address:
- /	ID NO. 91080252	38082			PO BOX 40207
	Association: Ple	SANG RIVER TRANSPORT SERVI	JE3		REDHILL 4071
	Existing Licence ID NO. NOT APP	• Holder: NOT APPLICABLE LICABLE	6)		Existing Licence Holder Address: NOT APPLICABLE
7)	Type of applicat	ion: NEW OPERATING LICENCE	8)		Operating Licence Number: LGKZN1403001860
	Vehicle Type: M	INIBUS TAXI	10)	,	1 X 9-16 (SEATED) + 0 (STANDING)
11)	Region: GREAT	ER NORTH			
12.1	2206LS2206LS00	054209 - UMDLOTI TO DURBAN			
	FROM APPROVED RANK ON M27 (PREVIOUSLY ROAD 96) AT CALTEX GARAGE, M27 TO AN ON-RAMP M4 SOUTH, LEFT M4 SOUTH UMHLANGA ROCKS DRIVE, LIGHTHOUSE ROAD, LEFT TANNAGER WAY, LAGOON DRIVE, LIGHTHOUSE ROAD ON-RAMP M4 SOUTH TO DURBAN, RIGHT ORDINANCE ROAD, BECOMING LEOPOLD STREET, RIGHT WARWICK AVENUE, RIGHT ALICE STREET, RIGHT GREY STREET, PRINCE EDWARD STREET TAXI RANK AND RETURN, LEFT FIELD STREET, RIGHT OLD FORT ROAD, LEFT M4, HENCE ALONG THE SAME WAY IN THE REVERSE DIRECTION.				
12.2	2206LS2206LS00	054210 - WATERLOO TO DURBAN			
	TO ROAD M27, N) STANGER STREET, RIGH	T IN	AD, STIFANOT ROAD 20214, PYTHON ROAD, WOODPECKER ROAD TO ORDINANCE ROAD, INTO LEOPOLD STREET, RIGHT INTO XI RANK.
		MON ROAD 2028, CROCODILE ROAD, P			OVISA ROAD, ROAD 20214, STIFANOT ROAD, ROAD 20114, LILLY O M4 OFF – RAMP SOUTH ALONG M4 TO -
	UMHLANGA ROO ROAD M4 SOUTI		ks drive, becoming ligh	ITHC	DUSE ROAD, TANNAGER WAY, LAGOON DRIVE, LIGHTHOUSE
	SECOND ALTER	NATIVE.			
	AVENUE, RIGHT	LINK ROAD, RIGHT RODGE ROAD TO M	4 ON-RAMP ALONG M4 IN	TO S	E, AND TURN AROUND AT THE TAXI RANK ON ARMSTRONG STANGER STREET, RIGHT ORDINANCE ROAD, INTO LEOPOLD T, LEFT INTO PRINCE ALFRED STREET TAXI RANK.
	RETURN ROUTE				
		DWARD STREET, LEFT INTO FIELD ST ERNATIVES SET OUT ABOVE IN REVER		RT F	ROAD, LEFT INTO STANGER STREET INTO M4 AND PROCEED
12.3		054211 - WATERLOO TO VERULAM			
	ROAD TO M27 A (B). FROM APPR	ONG M27 TO THE TAXI RANK IN IRELA	ND STREET AND RETURN OCODILE ROAD, TO ROAD	ALO 2025	50, ROAD 2026, LOVISA ROAD, 2028, CROCODILE ROAD, PLUM
	FIRST ALTERNA	TIVE			
		HE ROUTES AS SET OUT IN PARAGRAI RELAND STREET TAXI RANK AND RETU			O LOTUS ROAD, TEMPLE VALLEY, GARLAND STREET, MOSS
	SECOND ALTER	NATIVE			
	IRELAND TAXI R	ANK PROCEED TO SOUTH RIDGE, WAT	ERLOO MPA WAYBRIDGE	, M27	7 TO WATERLOO.
12.4	2206LS2206LS00	054212 - WATERLOO TO PHOENIX PLA	ZA		
	RÓAD TO M27 T				R ROAD, STIFANAT ROAD 20214, PYTHON ROAD, WOODPECKER , PROCEED ALONG PHOENIX HIGHWAY TO PHOENIX PLAZA TAXI
	20113, LEMON R		TREET ON M27 TO M4 ON	RAM	, LOVISA ROAD 20214, STIFANAT ROAD, ROAD 20114, LILLY ROAD IP SOUTH TO R79, OTTAWA R102 TO PHOENIX HIGHWAY, 'E.
12.5	2206LS2206LS00	054213 - PIESANG TO KWAMASHU STA	TION		
		ROAD 108466 (NEW ROAD) LEFT INTO AD TO RANK AND RETURN ALONG THE		YAL/	A ROAD, LEFT INTO SIBISI ROAD, RIGHT BHEJANE ROAD, RIGHT
12.6		054214 - PIESANG TO DURBAN	- SAME NUULE.		
	FROM RANK RO				SS ROAD BECOMING ROAD 102 UMNGENI ROAD, SOLDIERS WAY REET TO CENTENARY ROAD RANK.
	OFF RAMP WITH	INANDA ROAD, LEFT M21 INANDA ROA	AD THROUGH SPRINGFIEL	D PA	ESS ROAD RIGHT BECOMING R102, M25, RIGHT ALONG N2 TO N2 RK, RIGHT NORTH COAST ROAD, BECOMING UMNGENI ROAD, PICKING UP OF PASSENGERS ALONG UMNGENI ROAD).
	OFF RAMPWITH	M21 AND UMNGENI LEFT M19, INTO UM EFT INTO LEOPOLD STREET, WARWIC	MNGENI M19 CONNAUGHT	BRID	ESS ROAD BECOMING ROAD 102 M25, RIGHT N2 ALONG N2 TO ITS DGE, UMNGENI ROAD SOLDIERS WAY TAXI RANK, RIGHT INTO DAD TAXI RANK.(NO PICKING UP OF PASSENGERS ALONG

M.		transport		CAZETTE
23		transport Department:		GAZETTE
2		Transport		LGKZNG34-2023-NOV
~	ALANSANCE ANAL	Province of KwaZulu-Natal		REGION: ALL
1)	Application Nur	nber: APP0165923	2)	Gazette Number: LGKZNG34-2023-NOV
3)	Applicant: VP K		4)	Applicant Address:
	ID NO. 91080252 Association: Pll	ESANG RIVER TRANSPORT SERVICES		PO BOX 40207 REDHILL
5)	Existing Licenc	e Holder: NOT APPLICABLE	6)	4071 Existing Licence Holder Address:
0,	ID NO. NOT APP		0)	NOT APPLICABLE
	Tune of applicat	tion: NEW OPERATING LICENCE	0	Operating Licence Number: LGKZN1403001379
7) 9)	Vehicle Type: M		8) 10)	1 X 9-16 (SEATED) + 0 (STANDING)
11)	Region: GREAT		10)	
12.1	2206LS2206LS00	0054209 - UMDLOTI TO DURBAN		
	ON-RAMP M4 SC ON-RAMP M4 SC GREY STREET,	DUTH TO DURBAN, RIGHT ORDINANCE ROAD, BEC	LIGHTHOUSE ROA	TO AN AD, LEFT TANNAGER WAY, LAGOON DRIVE, LIGHTHOUSE ROAD STREET, RIGHT WARWICK AVENUE, RIGHT ALICE STREET, RIGHT REET, RIGHT OLD FORT ROAD, LEFT M4, HENCE ALONG THE SAME
12.2	2206LS2206LS00	0054210 - WATERLOO TO DURBAN		
	TO ROAD M27, M		STREET, RIGHT IN	DAD, STIFANOT ROAD 20214, PYTHON ROAD, WOODPECKER ROAD NTO ORDINANCE ROAD, INTO LEOPOLD STREET, RIGHT INTO IXI RANK.
	B) FROM APPROVED TAXI RANK MDENI ROAD, CROCODILE ROAD TO ROAD 20250, LOVISA ROAD, ROAD 20214, STIFANOT ROAD, ROAD 20114, LILLY ROAD 20113; LEMON ROAD 2028, CROCODILE ROAD, PLUM STREET 20108, ON M27 TO M4 OFF – RAMP SOUTH ALONG M4 TO - FIRST ALTERNATIVE.			
	UMHLANGA ROO ROAD M4 SOUT		ECOMING LIGHTH	OUSE ROAD, TANNAGER WAY, LAGOON DRIVE, LIGHTHOUSE
	SECOND ALTER	NATIVE.		
	AVENUE, RIGHT	LINK ROAD, RIGHT RODGE ROAD TO M4 ON-RAME	P ALONG M4 INTO	IE, AND TURN AROUND AT THE TAXI RANK ON ARMSTRONG STANGER STREET, RIGHT ORDINANCE ROAD, INTO LEOPOLD ET, LEFT INTO PRINCE ALFRED STREET TAXI RANK.
	RETURN ROUTE	Ξ.		
		EDWARD STREET, LEFT INTO FIELD STREET, RIGHT ERNATIVES SET OUT ABOVE IN REVERSE.	T INTO OLD FORT	ROAD, LEFT INTO STANGER STREET INTO M4 AND PROCEED
12.3	2206LS2206LS00	0054211 - WATERLOO TO VERULAM		
	ROAD TO M27 A (B). FROM APPF	LONG M27 TO THE TAXI RANK IN IRELAND STREET	AND RETURN AL DAD, TO ROAD 20	250, ROAD 2026, LOVISA ROAD, 2028, CROCODILE ROAD, PLUM
	FIRST ALTERNA	TIVE		
	OTREET WITO	HE ROUTES AS SET OUT IN PARAGRAPHS (A) AND RELAND STREET TAXI RANK AND RETURN ALONG		TO LOTUS ROAD, TEMPLE VALLEY, GARLAND STREET, MOSS
	SECOND ALTER	NATIVE		
40.		ANK PROCEED TO SOUTH RIDGE, WATERLOO MP/	A WAYBRIDGE, M2	27 TO WATERLOO.
12.4		0054212 - WATERLOO TO PHOENIX PLAZA		
	RÓAD TO M27 T	'PROVED TAXI RANK IN CROCODILE ROAD, BAT RC O M4 ON RAMP SOUTH TO R79 OTTAWA R102 TO F JRN ALONG THE SAME ROUTE.	DAD, WOODPECKE PHOENIX HIGHWA	ER ROAD, STIFANAT ROAD 20214, PYTHON ROAD, WOODPECKER Y, PROCEED ALONG PHOENIX HIGHWAY TO PHOENIX PLAZA TAXI
	20113, LEMON F		M27 TO M4 ON RAI	5, LOVISA ROAD 20214, STIFANAT ROAD, ROAD 20114, LILLY ROAD MP SOUTH TO R79, OTTAWA R102 TO PHOENIX HIGHWAY, TE.
12.5	2206LS2206LS00	0054213 - PIESANG TO KWAMASHU STATION		
		I ROAD 108466 (NEW ROAD) LEFT INTO ITHENDELE AD TO RANK AND RETURN ALONG THE SAME ROU		LA ROAD, LEFT INTO SIBISI ROAD, RIGHT BHEJANE ROAD, RIGHT
12.6	2206LS2206LS0	0054214 - PIESANG TO DURBAN		
	TO SOLDIERS W	IAY TAXI RANK, RIGHT INTO FIELD STREET, LEFT II	NTO LEOPOLD ST	
	OFF RAMP WITH	I INANDA ROAD, LEFT M21 INANDA ROAD THROUG	H SPRINGFIELD F	ESS ROAD RIGHT BECOMING R102, M25, RIGHT ALONG N2 TO N2 ARK, RIGHT NORTH COAST ROAD, BECOMING UMNGENI ROAD, D PICKING UP OF PASSENGERS ALONG UMNGENI ROAD).
	OFF RAMPWITH	M21 AND UMNGENI LEFT M19, INTO UMNGENI M19 LEFT INTO LEOPOLD STREET, WARWICK AVENUE	ONNAUGHT BR	ESS ROAD BECOMING ROAD 102 M25, RIGHT N2 ALONG N2 TO ITS IDGE, UMNGENI ROAD SOLDIERS WAY TAXI RANK, RIGHT INTO IOAD TAXI RANK.(NO PICKING UP OF PASSENGERS ALONG

		transport Department: Transport Province of KwaZulu-Natal		GAZETTE LGKZNG34-2023-NOV REGION: ALL
1)	Application Nun	ber: APP0165925	2)	Gazette Number: LGKZNG34-2023-NOV
3)	Applicant: BW F ID NO. 56022158 Association: BE		4)	Applicant Address: 33 BONIFACE AVENUE WOODLANDS 4004
5)	Existing Licence ID NO. 59101609	e Holder: JZ HLOBO 937087	6)	Existing Licence Holder Address: 33 BONIFACE AVE WOODLANDS
7) 9) 11)	Type of applicat Vehicle Type: M Region: DURBA		8) 10)	4004 Operating Licence Number: LGKZN1303000644 1 X 15 (SEATED) + 0 (STANDING)
12.1	21004R320AEU1 FROM APPROVE SMITH STREET, FRERE, QUMBU NO PICKING UP OUTBOUND FROM APPROVE	0053299 - DURBAN TO EAST LONDON ED TAXI RANK IN BROOK STREET, LEFT INTO TH LEFT INTO M4 / SOUTHERN FREEWAY, LEFT INT TSOLO JUNCTION INTO MTATA, IDUTYWA, BUT OF PASSENGERS ALONG THE WAY ED TAXI RANK IN EAST LONDON, PASSING TOW/	O N2, JOIN R56, TUF TERWORTH, EAST L ARDS BUTTERWORT	TINTO WEST STREET, RIGHT INTO BROAD STREET, RIGHT INTO RN RIGHT TO WIMPY AND JOIN N2, PASSING MT. AYLIFF, MT. ONDON. H, IDUTYWA INTO MTATA, INTO MT. FRERE, INTO AYLIFF AND JOIN ND PROCEED TO APPROVED TAXI RANK IN THEATRE LANE,
12.2	2206LS22024E10 INBOUND: FROM APPROVE STREET, LEFT II TAXI RANK NO PICKING OF OUTBOUND: FROM APPROVE	0053285 - DURBAN TO KOKSTAD ED TAXI RANK IN BROOK STREET (THEATRE LAN NTO M4 / JOINING SOUTHERN FREEWAY, LEFT II PASSENGERS ALONG THE WAY	NTO N2, JOIN R56 IN ET, INTO HOPE STRE	ST STREET, RIGHT INTO BROAD STREET, RIGHT INTO SMITH TO HOPE STREET, TURN RIGHT INTO DOWER STREET, KOKSTAD EET (R56), JOIN N2, INTO SOUTHERN FREEWAY (M4) AND PROCEED RN.
12.3	INBOUND: FROM APPROVE VICTORIA EMBA MATATIELE TAX NO PICKING OF OUTBOUND: FROM APPROVE	NKMENT, LEFT M4, LEFT INTO N2 AGAIN JOININ I RANK. PASSENGERS ALONG THE WAY	G R56, RIGHT TO WI STAD (HOPE STREE	TINTO WEST STREET, RIGHT INTO BROAD STREET, RIGHT INTO MPY, PROCEED TO KOKSTAD (HOPE STREET), LEFT INTO T), PROCEED TOWARDS WIMPY, JOIN R56 AND INTO N2 JOINING LANE, DIRECT AND RETURN.
12.4	INBOUND: FROM APPROVE STREET, LEFT II OUTBOUND: FROM APPROVE	NTO M4 / SOUTHERN FREEWAY, LEFT INTO N2, .	IOIN R56, TURN RIGI RDS WIMPY, JOIN R	ST STREET, RIGHT INTO BROAD STREET, RIGHT INTO SMITH HT TO WIMPY AND JOIN N2, PROCEED TO MOUNT FRERE. 56 AND INTO N2, JOINING SOUTHERN FREEWAY (M4) AND
12.5	2206LS3202OR1 INBOUND: FROM APPROVE STREET, LEFT II TSOLO JUNCTIC NO PICKING OF	0053296 - DURBAN TO BUTTERWORTH	IE), RIGHT INTO WES	ST STREET, RIGHT INTO BROAD STREET, RIGHT INTO SMITH HT TO WIMPY, JOIN N2, PASSING MT. AYLIFF, MR. FRERE, QUMBU,
12.6	N2 JOINING SOL			, INTO MT. AYLIFF, JOIN N2, TOWARDS WIMPY, JOIN R56 AND INTO I BROOK STREET (THEATRE LANE), DIRECT AND RETURN.
12.0	INBOUND: FROM APPROVE SMITH STREET,	D TAXI RANK IN BROOK STREET, LEFT INTO TH	O N2, TURN RIGHT	- INTO WEST STREET, RIGHT INTO BROAD STREET, RIGHT INTO TO WIMPY, INTO N2, PROCEED TO MT. AYLIFF, MT. FRERE, QUMBU, A, INTO KING WILLIAMSTOWN.
	OUTBOUND: FROM APPROVE	, TOWARDS WIMPY, JOIN R56 AND INTO N2 JOIN		WORTH, IDUTYWA, PROCEED TO MT. FRERE, AND INTO MT. EEWAY (M4) AND PROCEED TO APPROVED TAXI RANK IN THEATRE

		transport Department: Transport Province of KwaZulu-Natal	GAZETTE LGKZNG34-2023-NOV REGION: ALL
12.7	FROM BEREA R		TH STREET, TURN RIGHT JOIN SOUTH COAST N2, STRAIGHT TO PORT F, MOUNT FRERE AND ENTER QUMBU TAXI RANK AND RETURN (DROP OFF
12.8	INBOUND: FROM APPROVI STREET, LEFT II MOUNT FRERE, NO PICKING OF OUTBOUND: FROM APPROVI	NTO M4, JOINING SOUTHERN FREÈWAY, LEFT INTÖ N2, J QUMBU, TSOLO JUNCTION INTO BRIDGE ROAD UMTATA PASSENGERS ALONG THE WAY	NE AND JOIN N2 INTO DURBAN JOINING SOUTHERN FREEWAY (M4) AND
12.9	INBOUND: FROM (PIETERMARITZ FLETCHER NO PICKING UP OUTBOUND: FR	BURG FREEWAY), JOIN R56, RICHMOND PASS IXOPO, UN OF PASSENGERS ALONG THE WAY OM APPROVED TAXI RANK IN MOUNT FLETCHER, INTO M	ANE), RIGHT INTO WEST STREET, LEFT INTO RUSSELL STREET, LEFT JOIN N3 IZIMKULU, RIGHT TO WIMPY INTO KOKSTAD, CEDARVILLE MATATIELE INTO IATATIELE, INTO CEDARVILLE, INTO UMZIMKULU, INTO IXOPO TOWARDS ED TOWARDS APPROVED TAXI RANK IN THEATRE LANE, DIRECT AND
12.10	FROM BEREA R		TH STREET TURN RIGHT , JOIN SOUTH COAST N2, STRAIGHT TO PORT ALYIFF, MOUNT FRERE, QUMBU AND ENTER TSOLO AND RETURN (DROP

		transport Department: Transport Province of KwaZulu-Natal		GAZETTE LGKZNG34-2023-NOV REGION: ALL
1)	Application Nun	1ber: APP0165929	2)	Gazette Number: LGKZNG34-2023-NOV
3)	Applicant: BW H ID NO. 56022158 Association: BE		4)	Applicant Address: 33 BONIFACE AVENUE WOODLANDS 4004
5)	Existing Licence ID NO. 59101609	e Holder: JZ HLOBO 137087	6)	Existing Licence Holder Address: 33 BONIFACE AVE WOODLANDS
7) 9) 11)	Type of applicat Vehicle Type: M Region: DURBA		8) 10)	4004 Operating Licence Number: LGKZN1303000144 1 X 15 (SEATED) + 0 (STANDING)
12.1	FROM APPROVE SMITH STREET, FRERE, QUMBU NO PICKING UP OUTBOUND FROM APPROVE	LEFT INTO M4 / SOUTHERN FREEWAY, LEFT INTO TSOLO JUNCTION INTO MTATA, IDUTYWA, BUTT OF PASSENGERS ALONG THE WAY ED TAXI RANK IN EAST LONDON, PASSING TOWAF IMPY, JOIN R56 AND INTO N2 JOINING SOUTHER) N2, JOIN R56, TUF ERWORTH, EAST L RDS BUTTERWORT	TINTO WEST STREET, RIGHT INTO BROAD STREET, RIGHT INTO RN RIGHT TO WIMPY AND JOIN N2, PASSING MT. AYLIFF, MT. ONDON. H, IDUTYWA INTO MTATA, INTO MT. FRERE, INTO AYLIFF AND JOIN ND PROCEED TO APPROVED TAXI RANK IN THEATRE LANE,
12.2	2206LS22024E10 INBOUND: FROM APPROVE STREET, LEFT II TAXI RANK NO PICKING OF OUTBOUND: FROM APPROVE	0053285 - DURBAN TO KOKSTAD ED TAXI RANK IN BROOK STREET (THEATRE LANE NTO M4 / JOINING SOUTHERN FREEWAY, LEFT IN PASSENGERS ALONG THE WAY	ΤΌ Ν2, JOIN R56 IN Γ, INTO HOPE STRE	ST STREET, RIGHT INTO BROAD STREET, RIGHT INTO SMITH TO HOPE STREET, TURN RIGHT INTO DOWER STREET, KOKSTAD EET (R56), JOIN N2, INTO SOUTHERN FREEWAY (M4) AND PROCEED RN.
12.3	INBOUND: FROM APPROVE VICTORIA EMBA MATATIELE TAX NO PICKING OF OUTBOUND: FROM APPROVE	NKMENT, LEFT M4, LEFT INTO N2 AGAIN JOINING I RANK. PASSENGERS ALONG THE WAY	R56, RIGHT TO WI	INTO WEST STREET, RIGHT INTO BROAD STREET, RIGHT INTO MPY, PROCEED TO KOKSTAD (HOPE STREET), LEFT INTO T), PROCEED TOWARDS WIMPY, JOIN R56 AND INTO N2 JOINING LANE, DIRECT AND RETURN.
12.4	INBOUND: FROM APPROVE STREET, LEFT IF OUTBOUND: FROM APPROVE	NTO M4 / SOUTHERN FREEWAY, LEFT INTO N2, JC	DIN R56, TURN RIGI DS WIMPY, JOIN R	ST STREET, RIGHT INTO BROAD STREET, RIGHT INTO SMITH HT TO WIMPY AND JOIN N2, PROCEED TO MOUNT FRERE. 56 AND INTO N2, JOINING SOUTHERN FREEWAY (M4) AND
12.5	2206LS3202OR1 INBOUND: FROM APPROVE STREET, LEFT IF TSOLO JUNCTIC	0053296 - DURBAN TO BUTTERWORTH	E), RIGHT INTO WES	ND RETORN. ST STREET, RIGHT INTO BROAD STREET, RIGHT INTO SMITH HT TO WIMPY, JOIN N2, PASSING MT. AYLIFF, MR. FRERE, QUMBU,
12.6	FROM APPROVE N2 JOINING SOL 2206LS2206LS00 INBOUND: FROM APPROVE SMITH STREET, TSOLO JUNCTIC NO PICKING OF OUTBOUND:	ITHERN FREEWAY (M4) AND PROCEED TO APPRO 0053297 - DURBAN TO KING WILLIAMSTOWN ED TAXI RANK IN BROOK STREET, LEFT INTO THE LEFT INTO M4 / SOUTHERN FREEWAY, LEFT INTO IN INTO MTATA, IDUTYWA, BUTTERWORTH, TURN PASSENGERS ALONG THE WAY	OVED TAXI RANK IN ATRE LANE, RIGHT) N2, TURN RIGHT I RIGHT TO KOMGA	
	FROM APPROVE	, TOWARDS WIMPY, JOIN R56 AND INTO N2 JOINII		WORTH, IDUTYWA, PROCEED TO MT. FRERE, AND INTO MT. EEWAY (M4) AND PROCEED TO APPROVED TAXI RANK IN THEATRE



		transport Department: Transport Province of KwaZulu-Natal		GAZETTE LGKZNG34-2023-NOV REGION: ALL
1)	Application Num	nber: APP0165328	2)	Gazette Number: LGKZNG34-2023-NOV
3)	Applicant: MA Z ID NO. 82081751 Association: NC	32084	4)	Applicant Address: P O BOX 2945 PIETERMARITZBURG 3201
5)	Existing Licence ID NO. NOT APP	• Holder: NOT APPLICABLE LICABLE	6)	Existing Licence Holder Address: NOT APPLICABLE
7)	Type of applicat	ion: NEW OPERATING LICENCE	8)	Operating Licence Number: NOTAVAILABLE
9)	Vehicle Type: M	OTORCAR	10)	1 X 5 (SEATED) + 0 (STANDING)
11)	Region: UMGUN	IGUNDLOVU		
12.1	KZPRERC294853 THEREFROM AN		E IN PIETERMARIT	ZBURG TO POINTS WITHIN THE RADIUS OF 50 (FIFTY) KILOMETERS

		transport Department: Transport Province of KwaZulu-Natal		GAZETTE LGKZNG34-2023-NOV REGION: ALL
1)	Application Num	ber: APP0165934	2)	Gazette Number: LGKZNG34-2023-NOV
3)	Applicant: KC NG ID NO. 460326548 Association: GRE		4)	Applicant Address: 26 DEHRADUN ROAD NORTHDALE PIETERMARITZBURG 3201
5)	Existing Licence ID NO. NOT APPL	Holder: NOT APPLICABLE ICABLE	6)	Existing Licence Holder Address: NOT APPLICABLE
7)	Type of application	on: NEW OPERATING LICENCE	8)	Operating Licence Number: NOTAVAILABLE
9)	Vehicle Type: MI	NIBUS	10)	1 X 15 (SEATED) + 0 (STANDING)
11)	Region: UMGUN	GUNDLOVU		
12.1	2.1 22068T22068T00049164 - LINCOLN MEADE TO FREEDOM SQUARE PIETERMARITZBURG INBOUND: FROM ORIGIN AT LINCOLN MEADE TERMINUS AT CORNER GRIMTHORP AND STAMFORD ROADS ALONG STAMFORD ROAD INTO MCPHRSON ROAD INTO DUNSBY ROAD INTO GRIMTHORPE ROAD LEFT INTO MURRAY ROAD INTO HESKETH DRIVE LEFT INTO NEW ENGLAND ROAD RIGHT INTO SURREY ROAD, INTO BOSCHOFF STREET INTO LONGMARKET STREET LEFT INTO RETIEF STREET LEFT INTO CHURCH STREET LEFT INTO OLD MARKET ROAD, TO MARKET ROAD TO FREEDOM SQUARE TERMINUS. OUTBOUND: FROM FREEDOM SQUARE TERMINUS RIGHT INTO LONGMARKET STREET, LEFT INTO BOSCHOFF STREET AND FOLLOW SAME ROUTE AS INBOUND ROUTE TO POINT OF ORIGIN AT LINCOLN MEADE TERMINUS.			
12.2	INBOUND: FROM ORIGIN AT PORTLAND ROAD LONGMARKET ST ALTERNATIVE INE MARKET STREET OUTBOUND: FRO DURBAN ROAD, L MURRAY ROAD, L	D, LEFT INTO CB DOWNS ROAD RIGHT INTO MARKET ROAD REET, LEFT INTO RETEIF STREET, LEFT INTO CHURCH ST 30UND: SAME AS ABOVE TO N3, TO CHURCH STREET GRE TO FREEDOM SQUARE TERMINUS. M FREEDOM SQUARE TERMINUS INTO ARCHBELL STREET LEFT INTO BLACKBURROW ROAD RIGHT INTO HESKETH DI	AT AND L D INTO N IREET, L EYTOWN T, LEFT I RIVE, RIG	ESTER BROWN ROADS INTO SHORTS RETREATS ROAD LEFT INTO 3 LEFT INTO DURBAN ROAD, INTO COMMERCIAL ROAD, RIGHTINTO EFT INTO OLD MARKET STREET TO FREEDOM SQUARE TERMINUS. I ROAD OFF RAMPLEFT INTO CHURCH STREET LEFT INTO OLD NTOLOOP STREET, RIGHT INTO COMMERCIAL STREET, INTO GHT INTO FOXON ROAD, LEFT INTO VARLEY ROAD, RIGHT INTO HT INTO SHORTS RETREATS ROAD TO MKHONDENI TERMINUS AT
12.3	INBOUND: FROM LYNFIELD I COMMERCIAL RO TERMINUS AT FR FREEDOM SQUAR	AD LEFT INTO LONGMARKET STREET, LEFT INTO RETIEF EEDOM SQUARE.	S ROAD I STREET .EFT INT	EFT INTO MARKET STREET LEFT INTO N3 DURBAN ROAD INTO LEFT INTO CHURCH STREET LEFT INTO OLD MARKET STREET TO OUTBOUND: FROM TERMINUS AT O COMMERCIAL ROAD, INTO DURBAN ROAD, INTO N3, LEFT INTO

		transport Department: Transport Province of KwaZulu-Natal		GAZETTE LGKZNG34-2023-NOV REGION: ALL	
1)	Application Nur	nber: APP0165936	2)	Gazette Number: LGKZNG34-2023-NOV	
3)	Applicant: MN M ID NO. 64050653	//VELASE	4)	Applicant Address: PO BOX 33 CATO RIDGE 3680	
5)	Existing Licenc ID NO. NOT APP	e Holder: NOT APPLICABLE PLICABLE	6)	Existing Licence Holder Address: NOT APPLICABLE	
7)	Type of applica	tion: NEW OPERATING LICENCE	8)	Operating Licence Number: LGKZN0403000750	
9)	Vehicle Type: M		10)	1 X 9-16 (SEATED) + 0 (STANDING)	
11)	Region: UMGUN		,		
12.1	2100H32100H30	0053126 - NTUKUSWENI TO CATO RIDGE			
	ROAD RETURN MZOMUNYE RO DRIVE, TURN LE	TO SIHONQANE DRIVE, TURN RIGHT TO MAI AD, TURN LEFT TO SIHONQANE DRIVE,TURI	KHANDA ROAD,TURN F N LEFT TO MAKATI ROA SIHONQANE ROAD, TU	HOOL,TURN LEFT MASHAYIBOBU ROAD TO KWAJABULA LION PARK RIGHT TO MAQATHA ROAD(SIWENI) AND RETURN LEFT TO AD NCONCOSI PICK UP AND DROP, TURN LEFT TO SIHONQANE URN RIGHT INTO MANQINI ROAD, TURN RIGHT TO M52, TURN RIGHT JRN.	
12.2	22068T22068T00	0057758 - UMSUNDUZI TO CAMPERDOWN			
	TO M54 PICK AN KWAXIMBA TAX	ND DROP, TURN LEFT CROSS THE BRIDGE (I I RANK. FROM KWAXIMBA TAXI RANK JOIN N	JMNGENI) UNTIL ETHEI //52 (MAGAYISA ROAD)	INI PRIMARY SHOOL, TURN LEFT TO MUTHI ROAD (MVWENI) RETURN IKU STORE, TURN BACK TO D1004, TURN RIGHT INTO M54 UNTIL I PICK AND DROP, TURN RIGHT TO EDDIE HAGAN DRIVE, TURN B INTO CAMPERDOWN TAXI RANK DIRECT AND RETURN.	
12.3	22065Q22068T1	0057749 - UMSUNDUZI TO CATO RIDGE			
		4 PICK AND DROP, TURN LEFT CROSS THE E		INI PRIMARY SCHOOL, TURN LEFT TO MUTHI ROAD (MVWENI) ITIL ETHEKU STORE, TURN BACK TO D1004, TURN RIGHT INTO M54	
	INTO CATO RID	GE TAXI RANK DIRECT AND RETURN.	PICK AND DROP, TURN	RIGHT TO EDDIE HAGAN DRIVE, TURN RIGHT R103, TURN RIGHT	
12.4	22068T2206RK1	0133276 - NTUKUSWENI TO PINETOWN			
	FROM NTUKUSWENI RANK (KWANYONI) TO SIHONQANE DRIVE PASS ST JULIUS SCHOOL, TURN LEFT MASHAYIBOVU ROAD TO KWAJABULA LION ROAD RETURN TO SIHONQANE DRIVE, TURN RIGHT TO MAKHANDA ROAD, TURN RIGHT TO MAQATHA ROAD (SIWENI) AND RETURN LEFT TO MZOMUNYE ROAD, TURN LEFT TO SIHONQANE, TURN LEFT TO MAKATI ROAD NCONCOSI PICK UP AND DROP, TURN LEFT TO SIHONQANE DRIVE, TURN LEFT INTO VONONO ROAD, TURN RIGHT TO M52, TURN LEFT PICK UP AND DROP R103, TURN LEFT INTO N3, TURN LEFT INTO M13, TURN LEFT INTO STANFIELD ROAD, TURN RIGHT INTO MOODLEY STREET, ENTER TAXI RANK IN PINETOWN, DIRECT AND RETURN.				
12.5	22068T2206LS10	0133277 - UMSUNDUZI TO DURBAN			
	TO M54 PICK AN KWAXIMBA TAX R103, TURN LEF THEATRE STRE OUTBOUND	ID DROP, TURN LEFT CROSS THE BRIDGE (U I RANK. FROM KWAXIMBA TAXI RANK JOIN N FT INTO N3, TURN LEFT INTO MARRY ROAD, ET.	JMNGENI) UNTIL ETHEI //52 (MAGAYISA ROAD) TURN LEFT INTO WEST	RIMARY SCHOOL, TURN LEFT TO MUTHI ROAD (MVWENI) RETURN KU STORE, TURN BACK TO D1004, TURN RIGHT INTO M54 UNTIL PICK AND DROP, TURN RIGHT TO EDDIE HAGAN DRIVE, TURN LEFT T STREET, TURN LEFT TO BROOK STREET ENTER THE RANK IN	
	INTO EDDIE HA	GAN DRIVE, TURN LEFT INTO WEST STREET, GAN DRIVE, TURN LEFT INTO MAGAYISA RO	AD ENTER TAXI RANK I	E STREET ENTER INTO N3, TURN RIGHT INTO R103, TURN RIGHT IN MSUNDUZI TAXI RANK (KWAXIMBA).	
12.6	22068T22065P10	0133278 - UMSUNDUZI TO HAMMERSDALE			
	M54 PICK AND E KWAXIMBA TAX	DROP, TURN LEFT CROSS THE BRIDGE (UMN I RANK JOIN M52 (MAGAYISA ROAD) PICK AN	NGENI) UNTIL ETHEKU S ND DROP, TURN RIGHT	RIMARY SCHOOL, TURN LEFT TO MUTHI ROAD(MVWENI RETURN TO STORE, TURN BACK TO D1004, TURN RIGHT INTO M54 UNTIL I TO EDDIE HAGAN DRIVE, TURN LEFT R103, ENTER M50, TURN LEFT I RIGHTKELLY ROAD ENTER TAXI RANK IN HAMMARSDALE, DIRECT	
12.7	2100H32100H30	0053125 - CATO RIDGE TO PIETERMARITZBU	JRG		
	TO ALEN PATO	NAVENUE DROP OFF ONLY ENTER CHIEF AL PIETERMARITZ, TURN RIGHT TO BOSHOFF S	LBERT LUTHULI TURN F	UP AND DROP TURN RIGHT TO UMLAAS ROAD INTO N3 TURN LEFT RIGHT INTO LANGA LIBALELE STREET, TURN LEFT RETIEF STREET, HOSEEN HAFFEJJEE STREET TURN LEFT HOOSEN HAFFEJEE	
	OUTBOUND				
	FROM TAXI RAN R103, AND TURI	IK INTO HAFFWJEE STREET, TURN RIGHT M. N LEFT TO CATO RIDGE TAXI RANK.	ASUKWANA ROAD, TUF	RN LEFT TO OLD MAIN ROAD, TURN RIGHT INTO N3, TURN LEFT	
12.8	2100H321002M1	0053127 - NTUKUSWENI TO PIETERMARITZE	BURG		
	PARK ROAD RE MZOMUNYE RO DRIVE, TURN LE UP AND DROP T RIGHT INTO LAN	TURN TO SIHONQANE DRIVE, TURN RIGHT T AD, TURN LEFT TO SIHONQANE DRIVE, TUR FFT INTO VONON ROAD, TURN RIGHT TO MS TURN RIGHT TO UMLAAS ROAD INTO N3 TUF	TO MAKHANDA ROAD, 1 N LEFT INTO MAKATI R 2, TURN RIGHT PICK UI RN LEFT TO ALAN PATC STREET, TURN LEFT TO	S SCHOOL, TURN LEFT MASHAYIBOMVU ROAD TO KWAJABULA LION TURN RIGHT TO MANQATHA ROAD (SIWENI) AND RETURN LEFT TO ROAD NCONCOSI PICK UP AND DROP, TURN LEFT TO SIHONQANE IP AND DROP R103, TURN RIGHT INTO N3 TURN LEFT INTO R603 PICK DN AVENUE DROP OFF ONLY ENTER CHIEF ALBERT LUTHULI TURN D PIETERMARITZ, TURN RIGHT TO BOSHOFF STREET, TURN RIGHT IXI RANK DIRECT AND RETURN.	



transport

Department: Transport **Province of KwaZulu-Natal**

GAZETTE LGKZNG34-2023-NOV REGION: ALL

12.9 2100H32100H300053128 - UMSUNDUZI TO PIETERMARITZBURG

FROM UMSUNDUZI (KWAXIMBA) TAXI RANK RIGHT INTO M54 PASS EMKHATHINI PRIMARY SCHOOL, TURN LEFT TO MUTHI ROAD (MVWENI) RETURN TO M54 PICK AND DROP, TURN LEFT CROSS THE BRIDGE (UMNGENI) ETHEKU STORE, TURN BACK TO D1004, TURN RIGHT INTO M54 UNTIL KWAXIMBA TAXI RANK, FROM KWAXIMBA TAXI RANK JOIN M52 (MAGAYISA ROAD) PICK AND DROP, TURN RIGHT TO EDDIE HAGAN DRIVE, TURN RIGHT R103, TURN RIGHT INTO N3 TURN LEFT INTO R603 PICK UP AND DROP TURN RIGHT TO UMLAAD ROAD INTO N3 TURN LEFT ALEN PATON AVENUE DROP OFF ONLY ENTER CHIEF ALBERT LUTHULI TURN RIGHT INTO LANGA LIBALELE STREET, TURN LEFT RETIEF STREET, TURN LFT TO PIETERMARITZ, TURN RIGHT TO BOSHOFF STREET, TURN RIGHT HOSEEN HAFFEJEE TERMINAL NO.1 TAXI RANK DIRECT AND RETURN.

(II) FROM UMSUNDUZI (KWAXIMBA) TAXI RANK, TURN RIGHT TO M52 ENTER THE PICK POINT NO.3 (KWAMDLULI), TURN LEFT NAGLE DAM ROAD (M52) PASS NO.8,NO.7,NO.6,NO.5,NO.4,NO.3,NO.2,NO.1 PICK UP AND DROP, TURNRIGHT TO MBAVA & NAGLE DAM PICK UP DROP AND TURN BACK INTO M52 TO ENTER THE PICK POINT NO.3 (KWAMDLULI), TURN RIGHT CROSS THE BRIDGE STRICTLY NO PICK UP UNTIL R103 PICK UP AND DROP, TURN RIGHT INTO N3 TURN LEFT TO ALEN PATON AVENUE DROP OFF ONLY ENTER CHIEF ALBERT LUTHULI TURN RIGHT INTO LANGA LIBALELEL STREET, TURN LEFT RETIEF STREET, TURN LEFT TO PIETERMARITZ, TURN RIGHT TO BOSHOFF STREET, TURN RIHGT HOSEEN HAFFEJEE STREET, TURN LEFT HOOSEN HAFFEJEE TERMINAL NO.1 TAXI RANK DIRECT AND RETURN.

(III) FROM UMSUNDUZI (KWAXIMBA) TAXI RANK, TURN RIGHT TO M54 ENTER ISITHUMBA PICK POINT NO.1 PASS ISITHUMBA TOUISM, PASS INTONGELA SCHOOL (ISIKHELEKEHLE) JOIN R103 PASS INCHANGA NO PICK UP, ENTER RADHOR, R103 PICK UP AND DROP TURN RIGHT INTO N3 TURN LEFT INTO R603 PICK UP AND DROP TURN RIGHT TO UMLAAS ROAD INTO N3 TURN LEFT TO ALEN PATON AVENUE DROP OFF ONLY ENTER CHIEF ALBERT LUTHULI TURN RIGHT INTO LANGA LIBALELE STREET, TURN LEFT REFF STREET, TURN LEFT TO PIETERMARTZ, TURN RIGHT RIGHT BOSHOFF STREET, TURN RIGHT HOSSEEN HAFFEJJEE STREET, TURN LEFT HOOSEN HAFFEJEE TERMINAL NO.1 TAXI RANK DIRECT AND RETURN.

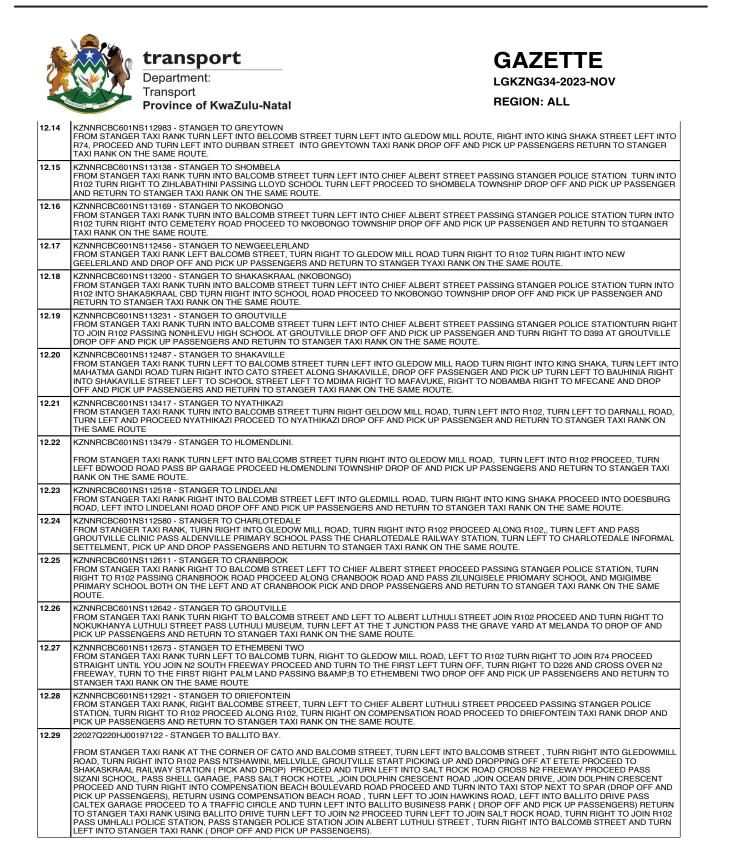
		transport Department: Transport Province of KwaZulu-Natal		GAZETTE LGKZNG34-2023-NOV REGION: ALL
1)	Application Num	ber: APP0165465	2)	Gazette Number: LGKZNG34-2023-NOV
3) 5)			4) 6)	Applicant Address: P O BOX 3443 MTUBATUBA 3935 Existing Licence Holder Address:
5)	ID NO. 63110955		6)	PO BOX 3443 MATUBATUBA 3935
7)	Type of applicat	ion: NORMAL TRANSFER	8)	Operating Licence Number: LGKZN0603000833
9)	Vehicle Type: M	NIBUS	10)	1 X 15 (SEATED) + 0 (STANDING)
11)	Region: UMKHA	NYAKUDE		
12.1	FROM APPROVE	FURN LEFT ON RIVERVIEW ROAD, THEN TURN RIGHT ON	IN KWAMS	ANE TOWNSHIP FROM MTUBATUBA TAXI RANK, TURN LEFT ON 17, TURN LEFT ON N2 ROAD PASS FOUR OF US, MKHONZA, RN NO RESTRICTION ON PICK UP AND DROP PASSENGERS.

	I Start I	transport Department: Transport Province of KwaZulu-Natal		GAZETTE LGKZNG34-2023-NOV REGION: ALL
1)	Application Numb	er: APP0165466	2)	Gazette Number: LGKZNG34-2023-NOV
3)	Applicant: SR MA ID NO. 810426584 Association: VUL		4)	Applicant Address: P O BOX 234 KRANSKOP 3268
5)	Existing Licence I ID NO. NOT APPL	Holder: NOT APPLICABLE ICABLE	6)	Existing Licence Holder Address: NOT APPLICABLE
7)	Type of application	n: NEW OPERATING LICENCE	8)	Operating Licence Number: NOTAVAILABLE
9)	Vehicle Type: MIN	IIBUS	10)	1 X 15 (SEATED) + 0 (STANDING)
11)	Region: KING CE	ISHWAYO		
12.1	2207EP2207KA10146645 - FROM VULINDLELA TO KRANSKOP FROM VULINDLELA TAXI RANK (LINDELA) TURN LEFT TO P706. TURN LEFT TO (T-JUNCTION) P16/2 PASS JAMESON?S DRIFT TAXI RANK STRAIGHT TO KRANSKOP TAXI RANK DROP OFF AND LOAD PASSENGERS.RETURN USES THE SAME ROUTES AS PER FORWARD JOURNEY.ALTERNATIVE ROUTESFROM VULINDLELA TAXI RANK (LINDELA) TURN RIGHT TO P15 PASS NDONDONDWANE (MIDDLE DRIFT) STRAIGHT TO KRANSKOP TAXI RANK DROP OFF AND LOAD PASSENGERS.RETURN USES THE SAME ROUTE AS PER FORWARD JOURNEY			

		transport		GAZETTE	
9		Department:		LGKZNG34-2023-NOV	
4		Transport Province of KwaZulu-Natal		REGION: ALL	
1)	Application Nun	nber: APP0165939	2)	Gazette Number: LGKZNG34-2023-NOV	
,	Applicant: NP N ID NO. 88020307 Association: KV		4)	Applicant Address: PO BOX 130 KWANGWANASE 3973	
	Existing Licence ID NO. 72052257	e Holder: TJ TEMBE 760089	6)	Existing Licence Holder Address: PO BOX 130 KWANGWANASE 3973	
´	LICENCE AND C		8)	Operating Licence Number: 1264408	
	Vehicle Type: M		10)	1 X 9-16 (SEATED) + 0 (STANDING)	
<u> </u>	Region: UMKHA		_		
12.1	22079A1205GJ10	0052209 - KWANGWANASE TO JOHANNESBURG			
	BOOM GATE ST TSHEJUBA HOS GERMISTON WE	RAIGHT TO BHAMBANANA TO JOZINI DAM, PROCEED STRAI PITAL, PASS ERMELO WE PROCEED TO R17 BETHAL PASS	GHT TO	DCEED STRAIGHT TO R522/5 PASS SKHEMELELE TO MAKWAKWA NKONKONI AND RIGHT TO N2, NORTH PASS PHONGOLA PASS ND VIA KING ROSE LESLEY, PASS SPRINGS, PASS BENONI VIA EET, TURN TO WANDERES STREET TO THE PARK CITY TAXI RANK	
12.2	22079A21004R10	0052191 - KWANGWANASE TO DURBAN			
	MBAZWANA, PA PASS MBONAME TO DURBAN, MH	FROM KWANGWANASE WE TAKE R22/5 WEST ROAD, STRAIGHT TO PHELINDABA CYCLE, TURN LEFT TO R22, PASS NGUTSHANE, PASS MSELENI, MBAZWANA, PASS LOWER MKUZE, MDUKU, PASS HLUHLUWE, STRAIGHT TO WEST ROAD, TURN LEFT TO N2, SOUTH PASS MFEKAYI, MTUBATUBA, PASS MBONAMBI, TO MANDENI AND ONLY DROP PASSENGERS, PASS STANGER TAXI RANK, EMPANGENI, MAHARINI, GINGINDLOVU, STANGER ROAI TO DURBAN, MHLANGA TO THE ROBOD NEAR CASINO, WE TAKE ARGUI STREET, WE PASS TRAIN BRIDGE, TURN LEFT R102, MNGENI ROAD, PASS DURBAN STATION TO THE YMCA TAXI AND RETURN USING THE SAME ROUTE.			
12.3	22079A22077Z10	0052193 - KWANGWANASE TO MKUZE			
	FROM KWANGWANASE TAXI RANK WE TAKE R22/5 WEST ROAD, STRAIGHT TO PHELINDABA CYCLE, TAKE R522/5 WEST, PASS SCABAZINI, PASS SKHEMELELE, PASS MAKWAKWA, PASS BHAMBANANA, TURN INTO R22/51 PASS JOZINI, NKONKONI, TURN LEFT INTO N2 SOUTH, DRIVE 12KM, TURN LEFT INTO MKUZE TAXI RANK AND RETURN ON THE SAME ROUTE.				
12.4	22079A22079A00052194 - KWANGWANASE TO INGWAVUMA				
	FROM KWANGWANASE TAXI RANK WE TAKE R22/5 WEST ROAD, PASS PHELINDABA CYCLE, WE TAKE R522/5 STRAIGHT TO SCABAZINI, PASS SKHEMELELE PASS MAKWAKWA, BHAMBANANA AND PROCEED STRAIGHT INGWAVUMA ROPAD, PASS NTABEYENGWE TO INGWAVUMA TAXI RANK AND RETURN TO THE SAME ROUTE.				
12.5	22079A22079A00	0052195 - KWANGWANASE TO SKHEMELELE			
12.6	STRAIGHT TO R	VANASE TAXI RANK WE TAKE R22/5 WEST ROAD, PASS ZANG 1522/5, PASS SCABAZINI, PASS MTIKINI AND SKHEMELELE AF 1052196 - KWANGWANASE TO EPHONDWENI		PASS NONDWAYIZA, PASS PHELINDABA CYCLE, PROCEED IRN TO THE SAME ROUTE	
12.0	FROM KWANGW	VANASE TAXI RANK WE TAKE R22/5 WEST ROAD, PASS PHEI		, CYCLE, PROCEED STRAIGHT TO R522/5, PASS SCABAZINI, IDWENI MARKET, DIRECT AND RETURN USING THE SAME ROUTE	
12.7	,	0052197 - KWANGWANASE TO MBAZWANA	, 01 1101		
				YCLE, RETURN LEFT TO R22/0, PASS NSALAMANGA HIGH SCHOOL BAZWANA TAXI RANK, DIRECT AND RETURN ON THE SAME ROUTE	
12.8	22079A22079A00	0052198 - KWANGWANASE TO MANZENGWENYA			
	R22/0, PASS KO MAKATSINI, MAR	FROM KWANGWANASE TAXI RANK WE TAKE R22/5 WEST ROAD, PASS ZANGOMENI, KWA-NONDWAYIZA, PASS PHELINDABA CYCLE, TURN LEFT TO R22/0, PASS KOFI PRIMARY, VILANCE NSALAMANGA HIGH SCHOOL, PASS EGAGASINI, NGUTSHANA, LEFT TO D1849 STRAIGHT TO D1849, PASS MAKATSINI, MAPHOYISENI, EMTHUZINI, PASS HLAHLAMBA STRAIGHT TO CHITHIMUZI AND MANZENGWENYA PRIMARY SCHOOL AND DIRECT AND RETURN USING THE SAME ROUTE			
12.9	22079A22079A00	0052199 - KWANGWANASE TO EMFIHLWENI			
	MASINGA HOME	FROM KWANGWANASE TAXI RANK WE TAKE R22/5 WEST ROAD, TURN RIGHT INTO D1881, PASS SHAYIANA HIGH SCHOOL, PASS ZAMALEKA TO MASINGA HOME STRAIGHT ROAD TO MFIHLWENI ROYAL AND RETURN TO THE SAME ROUTE			
12.10	22079A22079A00	0052200 - KWANGWANASE TO KWAPHUZAMINI			
	SOKA LEZANGO	FROM KWANGWANASE TAXI RANK WE TAKE R22/5 EASTERN / NORTH LALA LODGE, PASS STAR OF THE SEA HIGH SCHOOL NEAR BORDER RIGHT TO SOKA LEZANGOMA, TURN LEFT ROAD NO NUMBER TO KWAPHUZA BORDER, PASS NAZARETH CHURCH TEMPLE AND MTHWETHWA OLD SHOP, STRAIGHT KWAPHUZA MINI BORDER POST DIRECT AND RETURN ON THE SAME ROUTE			
12.11	22079A2207XJ10	0052192 - KWANGWANASE TO EMPANGENI			
	FROM KWANGWANASE WE TAKE R22/5 WEST ROAD, STRAIGHT TO EPHELINDABA CYCLE AND CONTINUE TO R522/5, PASS SKHEMELE AND CROSS PONGOLA RIVER, PASS MALWALWA BOOM GATE PASS BHAMBANANA AND TURN LEFT TO R522/1 TO JOZINI PASS NKOKONI, TURN LEFT TO N2 SOUTH, STRAIGHT N2, PASS MKUZE, PASS BABAYALAA HOTEL, PASS HLUHLUWE, PASS MTUBA, VIA MBONAMBI, PASS NSELENI STRAIGHT N2 Y- JUNCTION, TURN RIGHT TO R102, WE GO STRAIGHT TO THE SECOND ROBOT, TURN LEFT, TAKE RIGHT TO TANNER ROAD, TURN LEFT TO B-RANK AND RETURN TO SAME ROUTE.				

		transport		GAZETTE	
23		Department:			
1		Transport		LGKZNG34-2023-NOV	
	ALLANDER SALES	Province of KwaZulu-Natal		REGION: ALL	
1)	Application Nun	nber: APP0165942	2)	Gazette Number: LGKZNG34-2023-NOV	
3)	Applicant: T MB ID NO. 92012258 Association: KW		4)	Applicant Address: PO BOX 494 KWANGWANASE KWAZULU-NATAL 3973	
5)	Existing Licence ID NO. NOT APF	e Holder: NOT APPLICABLE PLICABLE	6)	Existing Licence Holder Address: NOT APPLICABLE	
7)	Type of applicat	ion: NEW OPERATING LICENCE	8)	Operating Licence Number: LGKZN0603000116	
9)	Vehicle Type: M		10)	1 X 9-16 (SEATED) + 0 (STANDING)	
11)	Region: UMKHA				
12.1		0052191 - KWANGWANASE TO DURBAN			
	FROM KWANGWANASE WE TAKE R22/5 WEST ROAD, STRAIGHT TO PHELINDABA CYCLE, TURN LEFT TO R22, PASS NGUTSHANE, PASS MSELENI, MBAZWANA, PASS LOWER MKUZE, MDUKU, PASS HLUHLUWE, STRAIGHT TO WEST ROAD, TURN LEFT TO N2, SOUTH PASS MFEKAYI, MTUBATUBA, PASS MBONAMBI, TO MANDENI AND ONLY DROP PASSENGERS, PASS STANGER TAXI RANK, EMPANGENI, MAHARINI, GINGINDLOVU, STANGER ROAD TO DURBAN, MHLANGA TO THE ROBOD NEAR CASINO, WE TAKE ARGUI STREET, WE PASS TRAIN BRIDGE, TURN LEFT R102, MNGENI ROAD, PASS DURBAN STATION TO THE YMCA TAXI AND RETURN USING THE SAME ROUTE.				
12.2	22079A2207XJ10052192 - KWANGWANASE TO EMPANGENI FROM KWANGWANASE WE TAKE R22/5 WEST ROAD, STRAIGHT TO EPHELINDABA CYCLE AND CONTINUE TO R522/5, PASS SKHEMELE AND CROSS PONGOLA RIVER, PASS MALWALWA BOOM GATE PASS BHAMBANANA AND TURN LEFT TO R522/1 TO JOZINI PASS NKOKONI, TURN LEFT TO N2 SOUTH, STRAIGHT N2, PASS MKUZE, PASS BABAYALAA HOTEL, PASS HLUHLUWE, PASS MTUBA, VIA MBONAMBI, PASS NSELENI STRAIGHT N2 Y- JUNCTION, TURN RIGHT TO R102, WE GO STRAIGHT TO THE SECOND ROBOT, TURN LEFT, TAKE RIGHT TO TANNER ROAD, TURN LEFT TO B-RANK AND RETURN TO SAME ROUTE.				
12.3	22079A22079A00	0052196 - KWANGWANASE TO EPHONDWENI			
		FROM KWANGWANASE TAXI RANK WE TAKE R22/5 WEST ROAD, PASS PHELINDABA CYCLE, PROCEED STRAIGHT TO R522/5, PASS SCABAZINI, SHANGWANA, MTIKINI, SKHEMELELE, TURN TO D1894, PASS NDABA CLINIC, OPHONDWENI MARKET, DIRECT AND RETURN USING THE SAME ROUTE			
12.4	22079A22079A00	0052197 - KWANGWANASE TO MBAZWANA			
		FROM KWANGWANASE TAXI RANK WE TAKE R22/5 WEST ROAD, VIA PHELINDABA CYCLE, RETURN LEFT TO R22/0, PASS NSALAMANGA HIGH SCHOOL VIA GENERAL OR EGAGASINI, NGUTSHANA PASS MLAMULA, MSELENI HOSPITAL, MBAZWANA TAXI RANK, DIRECT AND RETURN ON THE SAME ROUTE			
12.5	22079A22079A00052198 - KWANGWANASE TO MANZENGWENYA				
	FROM KWANGWANASE TAXI RANK WE TAKE R22/5 WEST ROAD, PASS ZANGOMENI, KWA-NONDWAYIZA, PASS PHELINDABA CYCLE, TURN LEFT TO R22/0, PASS KOFI PRIMARY, VILANCE NSALAMANGA HIGH SCHOOL, PASS EGAGASINI, NGUTSHANA, LEFT TO D1849 STRAIGHT TO D1849, PASS MAKATSINI, MAPHOYISENI, EMTHUZINI, PASS HLAHLAMBA STRAIGHT TO CHITHIMUZI AND MANZENGWENYA PRIMARY SCHOOL AND DIRECT AND RETURN USING THE SAME ROUTE				
12.6	22079A22079A00	0052199 - KWANGWANASE TO EMFIHLWENI			
		/ANASE TAXI RANK WE TAKE R22/5 WEST ROAD, TURN RIGH STRAIGHT ROAD TO MFIHLWENI ROYAL AND RETURN TO T		D1881, PASS SHAYIANA HIGH SCHOOL, PASS ZAMALEKA TO E ROUTE	
12.7	22079A1205GJ10	0052209 - KWANGWANASE TO JOHANNESBURG			
	FROM KWANGWANASE WE TAKE R22/5 WEST ROAD PASS PHELINDABA CYCLE, PROCEED STRAIGHT TO R522/5 PASS SKHEMELELE TO MAKWAKWA BOOM GATE STRAIGHT TO BHAMBANANA TO JOZINI DAM, PROCEED STRAIGHT TO NKONKONI AND RIGHT TO N2, NORTH PASS PHONGOLA PASS TSHEJUBA HOSPITAL, PASS ERMELO WE PROCEED TO R17 BETHAL PASS TRICHARD VIA KING ROSE LESLEY, PASS SPRINGS, PASS BENONI VIA GERMISTON WE TAKE COMMERCIAL STREET STRAIGHT, TURN TO WALMARUS STREET, TURN TO WANDERES STREET TO THE PARK CITY TAXI RANK NO.1 AND RETURN USING THE SAME ROUTE.				

		transport Department: Transport		GAZETTE LGKZNG34-2023-NOV	
4	AND AND A DATE	Province of KwaZulu-Natal		REGION: ALL	
1)	Application Nun	nber: APP0165963	2)	Gazette Number: LGKZNG34-2023-NOV	
3)	Applicant: BI GU ID NO. 77032452 Association: ST		4)	Applicant Address: P.O BOX 4555 KWADUKUZA 4450	
5)	Existing Licence ID NO. NOT APF	Holder: NOT APPLICABLE	6)	Existing Licence Holder Address: NOT APPLICABLE	
7)	Type of applicat	ion: INCREASE IN CARRYING CAPACITY AND	0 COV 8)	Operating Licence Number: LGKZN0903000612	
9)	Vehicle Type: M		10)	1 X 22 (SEATED) + 0 (STANDING)	
11) 12.1	Region: ILEMBE	0191815 - STANGER TO DARNALL			
12.1	FROM STANGER	R TAXI RANK AT THE CORNER OF CATO STREET AN OAD, TURN LEFT INTO R102 TURN LEFT INTO D159	CROSS RAILWA	REET, TURN LEFT INTO BALCOMB STREET, TURN RIGHT INTO Y BRIDGE (PICK AND DROP PASSENGERS) PROCEED AND TUR PASSENGERS AT THE CORNER OF NALLAH AND SAMARDEE R	
12.2	FROM STANGEF			JRN LEFT INTO BALCOMB STREET, TURN RIGHT INTO GLEDOW ZINKWAZI, FORT PEARSON TUGELA, TURN LEFT TO JOIN D258	MILL
	PROCEED AND		AT THE SET OF	ROBOTS, PROCEED AND TURN LEFT INTO MANDENI TAXI RAN	К,
12.3	22027Q22068T10	191820 - STANGER TO PIETERMARITZBURG.			
	STREET, TURN I AND PROCEED LEFT TO BHAME	RIGHT INTO MAHTMA GHANDI STREET WHICH BEC WITH R74 PROCEED AND TURN LEFT INTO R33 PRO	OMES ALBERT LI OCEED PASSING A ROAD BECOMIN	EET, TURN RIGHT INTO BALCOMB STREET, TURN LEFT INTO C. .UTHULI STREET, JOIN R74, PASS MAPHUMULO, PASS KRANSK & SEVEN OAK, PASS NEW HANOVER PROCEED WITH R33 AND T NG CHURCH STREET TURN LEFT TO PIETERMARITZBURG TAXI E SAME ROUTE).	op Turn
12.4	FROM STANGER GLEDOWMILL R PASS MTUNZINI PROCEED AND	OAD, TURN LEFT INTO R102 PASSING MANDINI ,GI , PASS EMPANGENI USING R102 JOIN N2 TO MTUB/ FURN RIGHT INTO P55/2 PROCEED TO OPHONDWE	NGINDLOVU ANE ATUBA PASS HLU ENI AND DROP O	REET, TURN LEFT INTO BALCOMB STREET, TURN RIGHT INTO D TURN LEFT INTO R66, TURN RIGHT INTO R102 TO MTHUNZINI, UHLUWE, PASS MKHUZE, TURN RIGHT INTO P522/1 PASS JOZIN DFF PASSENGERS PROCEED AND JOIN R22, PROCEED UNTIL PASSENGERS AND BACK TO STANGER TAXI RANK)	, 1
12.5	FROM STANGEF ROAD, TURN RIG SHAKASKRAAL I SIZANI SCHOOL PROCEED AND PICK UP PASSEI CALTEX GARAG TO STANGER TA PASS UMHLALI	GHT INTO R102 PASS NTSHAWINI, MELLVILLE, GRO RAILWAY STATION (PICK AND DROP) PROCEED AI , PASS SHELL GARAGE, PASS SALT ROCK HOTEL, , FURN RIGHT INTO COMPENSATION BEACH BOULE' NGERS), RETURN USING COMPENSATION BEACH F E PROCEED TO A TRAFFIC CIRCLE AND TURN LEF XI RANK USING BALLITO DRIVE TURN LEFT TO JO	DUTVILLE START ND TURN LEFT IN JOIN DOLPHIN CI VARD ROAD PRC ROAD , TURN LEF T INTO BALLITO I IN N2 PROCEED N JOIN ALBERT LI	JRN LEFT INTO BALCOMB STREET, TURN RIGHT INTO GLEDOW PICKING UP AND DROPPING OFF AT ETETE PROCEED TO INTO SALT ROCK ROAD CROSS N2 FREEWAY PROCEED PASS SRESCENT ROAD, JOIN OCEAN DRIVE, JOIN DOLPHIN CRESCEN OCEED AND TURN INTO TAXI STOP NEXT TO SPAR (DROP OFF J FT TO JOIN HAWKINS ROAD, LEFT INTO BALLITO DRIVE PASS BUSINESS PARK (DROP OFF AND PICK UP PASSENGERS) RET TURN LEFT TO JOIN SALT ROCK ROAD, TURN RIGHT TO JOIN F JUTHULI STREET, TURN RIGHT INTO BALCOMB STREET AND TU	IT AND URN R102
12.6	FROM STANGER		RN RIGHT INTO N	CHIEF ALBERT STREET PROCEED STANGER PASSING POLICE NTSHAWINI AREA THEN LEFT AT MAGANGA COTTAGE TO DROP	' AND
12.7	FROM STANGEF ALONG R102 TU	RN LEFT SALT ROCK ROAD AND CROSSOVER N2 F RS PASSING CBD TO BP GARAGE TO SHEFIELD BE	REEWAY INTO S	EDOW MILL ROAD PROCEED AND TURN RIGHT TO JOIN R102 SHEFIELD BEACH ROAD PROCEED SHEFIELD BEACH ROAD DR(AND PICK UP PASSENGERS AND RETURN TO STANGER TAXI F	
12.8	FROM STANGER		OAD PASS UNDE	ALBERT LUTHULI STREET PROCEED PASSING STANGER POLI ERNEATH THE BRIDGE PROCEED STRAIGHT TO TINLEY MANOR AXI RANK ON THE SAME ROUTE.	
12.9	FROM STANGEF			02, TURN LEFT BEFORE PASSING GROUTVILLE HIGH SCHOOL 1 NGERS AND RETURN TO STANGER TAXI RANK ON THE SAME	THEN
12.10	FROM STANGER JOIN N2 NORTH		ED UNTIL TURN R	EDOW MILL ROAD LEFT INTO R102 RIGHT INTO R74 PROCEED TO RIGHT TO JOIN TO JOIN R618 TURN LEFT TO INYATHI ROAD AND STANGER TAXI RANK ON THE SAME ROUTE.	
12.11	FROM STANGER MILL ROAD PAS	SING GLEDOW SUGAR MILL DROP OFF PASSENGE	RS TO GLEDOW	GLEDOW MILL ROAD CROSS R102 THEN PROCEED ALONG GLEI MINI MARKET AND DROP OFF AND PICK UP PASSENGERS SERS AND RETURN TO STANGER TAXI RANK IN THE SAME ROU	
12.12	FROM STANGEF			DOW MILL ROAD TURN LEFT INTO R102 TURN RIGHT INTO R74 D RETURN TO STANGER TAXI RANK ON THE SAMEROUTE.	
12.13	FROM STANGEF	S113076 - STANGER TO TETE 8 TAXI RANK TURN INTO BALCOMB STREET TURN 102 PROCEED TUR4 RIGHT TETE TOWNSHIP DROP	LEFT INTO CHIEF	F ALBERT LUTHULI PROCEED PASSING STANGER POLICE STAT	



	transport Department: Transport Province of KwaZulu-	Natal	GAZETTE LGKZNG34-2023-NOV REGION: ALL
1)	Application Number: APP0165966	2)	Gazette Number: LGKZNG34-2023-NOV
3)	Applicant: FA MAPHUMULO ID NO. 6911215581085 Association: MIDLANDS TAXI ASSOCIATION	4)	Applicant Address: PO BOX 10541 MERRIVALE 3291
5)	Existing Licence Holder: NOT APPLICABLE ID NO. NOT APPLICABLE	6)	Existing Licence Holder Address: NOT APPLICABLE
7)	Type of application: NEW OPERATING LICE	NCE 8)	Operating Licence Number: NOTAVAILABLE
9)	Vehicle Type: MINIBUS	10)	1 X 15 (SEATED) + 0 (STANDING)
11)	Region: UMGUNGUNDLOVU		
12.2	RIGHT TO JOIN (N3) FREEWAY (EAST BOUND) A FROM MASUKWANE TAXI RANK, TURN LEFT INT TILL HOWICK AND UNDERBERG OFF RAMP, AT ROUTE BACK TO MPOPHOMENI. NB: RESTRICTED FROM PICKING UP ON FORW. BOSHOFF STREET, ONLY PICK UP MPOPHOMEI	ND THEN OPERATE AS PER ROUTE FO (M70) CHURCH STREET, TURN LE THE STOP SIGN, TURN LEFT INTO (F ARD ROUTE BETWEEN CHATTERTON NI AND INTENDED PASSENGERS ON DFF ALONG THE ROUTE, ONLY AT TH	INTO (R617) BOSTON ROAD AND THEN PROCEED TILL TURN (2) TO MASUKWANE TAXI RANK IN PIETERMARITZBURG. FT TO JOIN (N3) FREEWAY (WEST BOUND) AND THEN PROCEED 617) BOSTON ROAD AND THEN OPERATE AS PER FORWARD I ROAD AND CHURCH STREET, BUT AT SELGRO CENTRE ALONG LY AND CONVEY THEM TO MASUKWANE TAXI RANK FREE OF HE TAXI STOPS DESIGNATED BY THE MUNICIPALITY.
	FROM APPROVED TAXI RANK IN HOWICK, SOMI PASS THE FOLLOWING LOCATIONS SARMCOL, ROAD, TURN RIGHT AT TRAFFIC LIGHTS AT ME STORES, TUMBLE ROAD, EMAKANINI, N.P.B. AN CHRIS HANI HIGHWAY THEN TURN LEFT INTO N PASS MPOPHOMENI TAXI RANK PROCEED ALO EBUMNANDINI, MPOPHOMENI CEMENTARY ANI FROM WARD 8 (EMASHINGENI), MPOPHOMENI RANK AND EMHLANGENI THEN TURN RIGHT INT THEN TURN LEFT INTO MORLING STREET, TUR STREET AND THEN TURN LEFT INTO MAIN STRI LEFT INTO GREENDALE SHOPPING CENTRE AN	ME STREET TURN RIGHT INTO HARV MIDLANDS HOSPITAL (ENKAMBINI), RRIVALE SHELL SERVICE STATION, D THEN TURN RIGHT INTO MANDEL/ HILONGO ROAD AT ST. ANNE TRANS NG THE SAME ROAD TILL PASS TRANS O WARD 8 (EMASHINGENI). CEMENTARY AND EBUMNANDINI OF TO (R617) BOSTON ROAD AND THEN N RIGHT INTO SOMME STREET TAXI EET PASS HALFWAY TOYOTA, MINI N D THEN RETURN ALONG MAIN STRE	ARD STREET, TURN RIGHT INTO R103 MAIN STREET AND THEN GREENFIELD, ESOKENI AND THEN PROCEED INTO ZEEDERBERG IURN RIGHT INTO R617 BOSTON ROAD AND THEN PASS SATAN A HIGHWAY, TURN RIGHT INTO TAMBO ROAD, TURN LEFT INTO SITS TAXI RANK, TURN RIGHT INTO MANDELA HIGHWAY THEN NSITS TAXI RANK AT ANGLICAN CHURCH THEN PROCEED TO ERATE ALONG MANDELA HIGHWAY TILL PASS MPOPHOMENI TAXI FOLLOW FORWARD ROUTE TILL CROSS UMNGENI BRIDGE AND RANK THEN PROCEED STRAIGHT CROSS HARVARD STREET, BELL MARKET, ROMAN CATHOLIC CHURCH, SUNFIELD AND THEN TURN IET TILL TURN LEFT INTO GUSH AVE AT MINI MARKET, TURN RIGHT D MAIN STREET AND TURN RIGHT INTO MORLING STREET AND
12.3	ROUTE (2) TILL CEDARA INTERCHANGE AND TU CENTRE AND PROCEED TILL HILTON COLLEGE FROM HILTON COLLEGE (MAIN ENTRANCE) PR LEFT TO JOIN (N3) FREEWAY (WEST BOUND) AT	TURN RIGHT INTO HARVARD STREET JRN INTO (R103) OLD HOWICK ROAD MAIN ENTRANCE. DCEED ALONG (M80) HILTON AVENU ND THE PROCEED TILL HOWICK ANI PER FORWARD ROUTE TILL CROSS	, TURN RIGHT INTO (R103) MAIN STREET AND THEN OPERATE AS AND TURN LEFT INTO (M80) HILTON AVENUE PASS HILTON E TILL TURN RIGHT INTO (R103) OLD HOWICK ROAD AND TURN D UNDERBERG OFF RAMP AT THE STOP SIGN TURN RIGHT INTO UMNGENI BRIDGE AND TURN LEFT INTO MORLING STREET, TURN ITE OF (1.1) TO THE AFFECTED AREAS

		transport Department: Transport Province of KwaZulu-Natal		GAZETTE LGKZNG34-2023-NOV REGION: ALL	
1)	Application Num	iber: APP0165968	2)	Gazette Number: LGKZNG34-2023-NOV	
-,	Applicant: FA M. ID NO. 69112155 Association: MI		4)	Applicant Address: PO BOX 10541 MERRIVALE 3291	
	Existing Licence ID NO. NOT APP	▶ Holder: NOT APPLICABLE LICABLE	6)	Existing Licence Holder Address: NOT APPLICABLE	
7)	Type of applicat	ion: NEW OPERATING LICENCE	8)	Operating Licence Number: NOTAVAILABLE	
9)	Vehicle Type: M	INIBUS	10)	1 X 15 (SEATED) + 0 (STANDING)	
11)	Region: UMGUN	IGUNDLOVU			
12.1	22068322068T10	051237 - MPOPHOMENI TO PIETERMARITZBURG			
		MENI TAXI RANK PROCEED INTO MANDELA HIGHWAY, TURN N3) FREEWAY (EAST BOUND) AND THEN OPERATE AS PER		INTO (R617) BOSTON ROAD AND THEN PROCEED TILL TURN (2) TO MASUKWANE TAXI RANK IN PIETERMARITZBURG.	
	FROM MASUKWANE TAXI RANK, TURN LEFT INTO (M70) CHURCH STREET, TURN LEFT TO JOIN (N3) FREEWAY (WEST BOUND) AND THEN PROCEED TILL HOWICK AND UNDERBERG OFF RAMP, AT THE STOP SIGN, TURN LEFT INTO (R617) BOSTON ROAD AND THEN OPERATE AS PER FORWARD ROUTE BACK TO MPOPHOMENI.				
	BOSHOFF STREE		ERS ONI	ROAD AND CHURCH STREET, BUT AT SELGRO CENTRE ALONG Y AND CONVEY THEM TO MASUKWANE TAXI RANK FREE OF IE TAXI STOPS DESIGNATED BY THE MUNICIPALITY.	
12.2	22068A22068300	051236 - HOWICK TO MPOPHOMENI			
	FROM APPROVED TAXI RANK IN HOWICK, SOMME STREET TURN RIGHT INTO HARVARD STREET, TURN RIGHT INTO R103 MAIN STREET AND THEN PASS THE FOLLOWING LOCATIONS SARMCOL, MIDLANDS HOSPITAL (ENKAMBINI), GREENFIELD, ESOKENI AND THEN PROCEED INTO ZEEDERBERG ROAD, TURN RIGHT AT TRAFFIC LIGHTS AT MERRIVALE SHELL SERVICE STATION, TURN RIGHT INTO R617 BOSTON ROAD AND THEN PASS SATAN STORES, TUMBLE ROAD, EMAKANINI, N.P.B. AND THEN TURN RIGHT INTO MANDELA HIGHWAY, TURN RIGHT INTO TAMBO ROAD, TURN LEFT INTO CHRIS HANI HIGHWAY THEN TURN LEFT INTO MHLONGO ROAD AT ST. ANNE TRANSITS TAXI RANK, TURN RIGHT INTO MANDELA HIGHWAY THEN PASS MPOPHOMENI TAXI RANK PROCEED ALONG THE SAME ROAD TILL PASS TRANSITS TAXI RANK AT ANGLICAN CHURCH THEN PROCEED TO EBUMNANDINI, MPOPHOMENI CEMENTARY AND WARD 8 (EMASHINGENI).				
	FROM WARD 8 (EMASHINGENI), MPOPHOMENI CEMENTARY AND EBUMNANDINI OPERATE ALONG MANDELA HIGHWAY TILL PASS MPOPHOMENI TAXI RANK AND EMHLANGENI THEN TURN RIGHT INTO (R617) BOSTON ROAD AND THEN FOLLOW FORWARD ROUTE TILL CROSS UMNGENI BRIDGE AND THEN TURN LEFT INTO MORLING STREET, TURN RIGHT INTO SOMME STREET TAXI RANK THEN PROCEED STRAIGHT CROSS HARVARD STREET, BELL STREET AND THEN TURN LEFT INTO MAIN STREET PASS HALFWAY TOYOTA, MINI MARKET, ROMAN CATHOLIC CHURCH, SUNFIELD AND THEN TURN LEFT INTO GREENDALE SHOPPING CENTRE AND THEN RETURN ALONG MAIN STREET TILL TURN LEFT INTO GUSH AVE AT MINI MARKET, TURN RIGHT INTO MARE STREET, TURN RIGHT INTO KARKLOOF ROAD AND PROCEED LEFT INTO MAIN STREET AND TURN RIGHT INTO MORLING STREET AND TURN INTO SOMME STREET TAXI RANK.				
12.3	22068A22068T10	051238 - HOWICK TO HILTON COLLEGE			
	ROUTE (2) TILL (TREET TAXI RANK IN HOWICK TURN RIGHT INTO HARVARD CEDARA INTERCHANGE AND TURN INTO (R103) OLD HOWIC ROCEED TILL HILTON COLLEGE MAIN ENTRANCE.		, TURN RIGHT INTO (R103) MAIN STREET AND THEN OPERATE AS AND TURN LEFT INTO (M80) HILTON AVENUE PASS HILTON	
	LEFT TO JOIN (N ZEERDERBERG	3) FREEWAY (WEST BOUND) AND THE PROCEED TILL HOW	ICK ANE CROSS	E TILL TURN RIGHT INTO (R103) OLD HOWICK ROAD AND TURN DUNDERBERG OFF RAMP AT THE STOP SIGN TURN RIGHT INTO UMNGENI BRIDGE AND TURN LEFT INTO MORLING STREET, TURN TE OF (1.1) TO THE AFFECTED AREAS	

		transport Department: Transport		GAZETTE LGKZNG34-2023-NOV			
	ANALISING SAME	Province of KwaZulu-Natal		REGION: ALL			
1)	Application Nun	nber: APP0165975	2)	Gazette Number: LGKZNG34-2023-NOV			
3)	Applicant: BJ M ID NO. 62082958 Association: PIN		4)	Applicant Address: 9 MINORCA AVENUE MARIANHILL PARK			
5)	Existing Licence ID NO. NOT APF	e Holder: NOT APPLICABLE PLICABLE	6)	3610 Existing Licence Holder Address: NOT APPLICABLE			
7)	Type of applicat	ion: NEW OPERATING LICENCE	8)	Operating Licence Number: NOTAVAILABLE			
9)	Vehicle Type: M		10)	1 X 15 (SEATED) + 0 (STANDING)			
11)	Region: DURBA						
12.1		0049703 - CHARTER SERVICE					
	FROM PINETOW PASSENGERS E	'N TAXI ASSOCIATION (HILL STREET) TO POINTS WITHIN F N ROUTE	PROVINCE	OF KZN ONLY. NO PICKING UP OR SETTING DOWN OF			
12.2	2206RK21004R0	0049630 - PINETOWN TO DURBAN					
	UNDERWOOD R M5 WHICH BECC INTO ALICE STR	OMES SARNIA ROAD INTO UMBILO (R102), RIGHT INTO BE	ABENI ROA REA ROAE AL ROAD.	D AND CARVELL ROAD TO MAIN ROAD (M5) AND PROCEED ALONG), INTO LANCERS ROAD, LEFT INTO WARWICK AVENUE, RIGHT LEFT INTO ALIWAL STREET, LEFT INTO ORDNANCE ROAD, INTO			
	RETURN.						
	SWALES DRIVE) ROAD, UNDERW	, RIGHT INTO SARNIA ROAD (M5) TO ROSSBURGH TAXI R	ANK 95 AN	SOUTHERN FREEWAY, TAKE OFF RAMP RIGHT INTO M7 (EDWIN ID RETURN ALONG SARNIA ROAD (M5) WHICH BECOMES MAIN ET, RIGHT INTO HILL STREET, LEFT INTO LINK ROAD AND PROCEED			
	ALTERNATIVE.						
				THE INTERSECTION BETWEEN SARNIA AND STELLA ROAD THEN A ROAD AND PROCEED TO LINK ROAD TAXI RANK AS IN 1.1.			
12.3	2206RK21004R0	0049691 - PINETOWN TO DURBAN.					
	AND PROCEED AND TURN LEFT ROAD AND PRO RETURN TO N3	TO JOIN N3 TO DURBAN. UPON ENTERING DURBAN PROC OFF THE N3 AT TOLLGATE TO DROP OFF ONLY. RETURN CEED TO RANK 122 TO DROP OFF AND PICK UP PASSEN	CEED LEFT N ONTO N3 GERS. ITS HIGHW	FT INTO OLD MAIN ROAD (M31) AN PROCEED TO JOIN INTO M13 TO BRICK FIELD ROAD TO DROP OFF ONLY AND RETURN INTO N3 AND PROCEED TO OLD DUTCH ROAD, TURN RIGHT INTO MARKET /AY AND PROCEED ALONG M13 INTO OLD MAIN ROAD (M31)AND IREET.			
	ALTERNATIVE 1						
	BECOMING JAN			IT INTO OLD MAIN ROAD (M31) AND PROCEED ALONG (M31 TO M13 TO OLD DUTCH ROAD, RIGHT INTO MARKET ROAD TO RANK 122			
12.4	2206RK22065P0	0049688 - PINETOWN TO HAMMERSDALE					
	1.1. FROM PINETOWN HILL STREET TAXI RANK TURN RIGHT HILL STREET THEN JOINING ANDERSON ROAD - TURN LEFT AT THE ROBOT INTO OLD MAIN RD, RIGHT INTO M13 PROCEED TO KLOOF TAXI STOP-DROPPING – TO GILLITS TAXI STOP DROPPING AND PICKING UP PASSENGERS- TO EMBERTON TAXI STOP DROPPING AND PICKING UP PASSENGERS – TO POLO PONY TAXI STOP DROPPING AND PICKING UP PASSENGERS JOIN N3- TO CLIFFDALE TAXI STOP DROPPING AND PICKING UP PASSENGERS – ON THE N3 AT THE HAMMARSDALE INTERCHANGE TURN LEFT INTO P385 PASS WALLERS GARAGE TAXI STOP DROPPING AND PICKING UP PASSENGERS-HAMMARSDALE (WEBBER) TAXI STOP DROPPING AND PICKING UP PASSENGERS-CROSS THE BRIDGE TOWARDS MPUMALANGA T/SHIP TURN LEFT TO UNIT 6(H) TAXI STOP DROPPING AND PICKING UP PASSENGERS- TO UNIT 3 (C) TAXI STOP DROPPING AND PICKING UP PASSENGERS UNIT 4(D) TAXI STOP DROPPING AND PICKING UP PASSENGERS- TO MIT 3 (C) TAXI STOP DROPPING AND PICKING UP PASSENGERS NUIT 4(D) TAXI STOP DROPPING AND PICKING UP PASSENGERS- TO MIT 3 (C) TAXI ANK DROPPING AND PICKING UP PASSENGERS AND RETURN TO PINETOWN TAXI RANK ALONG THE SAME ROUTE.						
	NB : ROUTE TO PER DAY.	BE OPERATED STRICTLY IN ACCORDANCE WITH AGREEN	IENT WITH	H MPUMALANGA TAXI ASSOCIATION – LIMITED TO 37 VEHICLES			
	1.2 PINETOWN T	AXI RANK TO HAMMARSDALE INDUSTRIAL AREA.					
	FROM PINETOWN HILL STREET TAXI RANK, RIGHT HILL STREET THEN JOINING ANDERSON ROAD TURN LEFT INTO OLD MAIN RD PROCEED AND TUR RIGHT INTO M13 PASS KLOOF, DROOPING AND PICKING UP PASSENGERS, TO MAYTIME, DROPPING AND PICKING UP PASSENGERS, TO GILLITS DROPPING AND PICKING UP PASSENGERS, TO EMBERTON DROPPING AND PICKING UP PASSENGERS, TO POLO PONY DROPPING AND PICKING UP PASSENGERS- JOINING N3 CLIFFDALE TAXI STOP DROPPING AND PICKING UP PASSENGERS, AND RETURN TO N3 AND PROCEED TO HAMMARSDAL INTERCHANGE, LEFT INTO P385 DROPPING AND PICKING UP PASSENGERS, TO WALLERS GARAGE, DROPPING AND PICKING UP PASSENGERS, TUR LEFT TOWARDS HAMMARSDALE INDUSTRIAL AREA, DROPPING AND PICKING UP PASSENGERS, TURN RIGHT TO HAMMARSDALE SHOPPING CENTRI DROPPING AND PICKING UP PASSENGERS, TURN RIGHT TO UMLABA VILLAGE, DROPPING AND PICKING UP PASSENGERS, RETURN BACK TO PINETOWN ALONG THE SAME ROUTE DROPPING AND PICKING UP PASSENGERS AND RETURN ALONG THE SAME ROUTE IN REVERSE.						
	NB : ROUTE TO PER DAY.	BE OPERATED STRICTLY IN ACCORDANCE WITH AGREEM	MENT WITH	HMPUMALANGA TAXI ASSOCIATION – LIMITED TO 37 VEHICLES			
12.5		0049690 - 4. PINETOWN TO SPRINGFIELD PARK.					
	PROCEED ALON	IG M19 TO THE INTERSECTION WITH N2. TURNS LEFT SEI	RVICE ROA	INTO OLD MAIN ROAD (M31) LEFT INTO ST. JOHNS AVENUE (M19), AD, RIGHT INANDA ROAD (M21) AND PROCEED TO SPRINGFIELD IN ALONG THE SAME ROUTE TO PINETOWN IN REVERSE.			
	NB: NO RANKING	NB: NO RANKING IS PERMITTED IN SPRINGFIELD AND PASSENGERS MAY ONLY BE PICKED UP AND OR SET AT DESIGNATED TAXI STOPS.					

		transport		GAZETTE
Q.		Department:		LGKZNG34-2023-NOV
		Transport		REGION: ALL
	AAAAAAAAAAAAAAAAAAAAAAAAAAAAAAAAAAAAAA	Province of KwaZulu-N	Natal	REGION. ALL
12.6	2206RK2206RK00	0144121 - PINETOWN TO WESTW	OOD MALL VIA WESTVILLE NORTH.	
		ALONG THE ROUTE E.G. WESTV	ITO ANDERSON ROAD RIGHT INTO OLD MAIN ROAD, PR ILLE CENTRE AND RETURN LEFT INTO UNIVERSITY RO/	
12.7	2206RK2206RK0	0144122 - PINETOWN TO UNIVER	SITY OF KWAZULU NATAL VIA WESTVILLE.	
	PASSENGERS A	T WESTVILLE CENTRE AND PRO	DERSON, RIGHT INTO OLD MAIN ROAD, PROCEED TO CC CEED STRAIGHT TO UNIVERSITY WESTVILLE CAMPUS / PASSENGERS OUTSIDE WESTWOOD MALL (UNIVERSITY	AND RETURN USING THE SAME ROUTE.
12.8	2206RK2206SA00	0049693 - PINETOWN TO PHOENI	IX	
	PASSENGERS, T		N RIGHT INTO HILL STREET, JOINING ANDERSON ROAD, JE (M19), TURN LEFT INTO N2, INTO THE M41 OFF-RAMP	
12.9	2206RK2209WC0	00049689 - PINETOWN TO ISIPING	GO	
	TAXI STOP, DRO COAST ROAD, LI RANK AT THE IN LEFT INTO N2 AN RIGHT INTO ESC	IPPING PASSENGERS-TAKE RIGH EFT INTO R102 DROPPING PASS TERSECTION OF OLD MAIN ROA ND TAKE LEFT TO N3 TAKE LEFT COMBE ROAD, DROPPING PASSE	E AS UMLAZI NMR UP TO N2, LEFT EXIT 154 LEFT INTO C HT INTO M30/SOUTH COAST ROAD, LEFT INTO PRINCE M ENGERS, BECOMING JEFFELS ROAD, LEFT ALONG JEF ID AND PARDY ROAD. RETURN TRIP: RETURN TO M35/O INTO M13, TAKE LEFT EDEN ROAD, RIGHT M5/ STAPLET ENGERS AT FRAME TAXI STOP, TURN LEFT TAKE SHEPS I INTO OLD MAIN ROAD, LEFT ANDERSON ROAD, LEFT S	MCWAYIZENI DRIVE, LEFT INTO OLD SOUTH IFELS ROAD, RIGHT INTO OLD MAIN ROAD AND LD MAIN ROAD, TURN RIGHT INTO R102 AND TON ROAD, LEFT M31/OLD MAIN ROAD, TURN STONE ROAD, TURN RIGHT INTO CROMPTON
12.10	KZN601NS11673	2 - PINETOWN TO WESTMEAD IN	IDUSTRIAL AREA.	
	AND SETTING DO	OWN PASSENGERS ON THE INDU	NANK RIGHT TO ANDERSON ROAD LEFT TO OLD MAIN RUUSTRIES PROCEED TO MOTALA FARM WHICH IS SITUAT NAD TO EDGEWOOD COLLEGE RETURN TO OLD MAIN RO AXI RANK.	TED ALONG FACTORIES PICK UP AND SET
12.11	KZN601NS11678	1 - PINETOWN TO WESTVILLE PF	RISON	
	N3, OFF RAMP T		IT TO ANDERSON ROAD, LEFT TO OLD MAIN ROAD, RIGH OAD, RIGHT TO ACCESS ROAD, TO WESTVILLE PRISON	
12.12	FROM PINETOW INTERSECTION (TO HIGGINSON H HOSPITAL AND F ALTERNATIVE R FROM PINETOW UNDERWOOD R	OF ST JOHNS AVENUE, TURN RI(HIGHWAY, LEFT TO WESTCLIFFE RETURN ON THE SAME ROUTE T OUTE: N HILL STREET TAXI RANK TURN OAD, RIGHT TO LIMPUS ROAD, IN	SPITAL ANDERSON ROAD TURN RIGHT OLD MAIN ROAD LEFT GHT ON ST JOHN AVENUE JOINING M7 OFF RAMP AND E OFF RAMP LEFT TO RK KHAN CIRCLE, AND TURN RIGH O PINETOWN HILL STREET TAXI RANK, N RIGHT TO ANDERSON ROAD, RIGHT TO OLD MAIN RO/ NTO HANS DETTMAN ROAD, LEFT TO HIGGINSON HIGHV SITE RK KHAN HOSPITAL AND RETURN ON THE SAME F	TURN RIGHT OT HANS DETTMAN ROAD, LEFT IT TO RANK NO.109 OPPOSITE RK KHAN AD, RIGHT TO STAPLETON ROAD, LEFT TO WAY, LEFT TO WESTCLIFFE OFF RAMP, LEFT
12.13	FROM PINETOW TURN RIGHT TO ALTERNATIVE R PINETOWN TO P FROM PINETOW	SPINE ROAD LEFT TO PAVILION OUTE AVILION SHOPPING CENTRE N HILL STREET TAXI RANK RIGH O AND TURN RIGHT TO SPINE RI	OPPING CENTRE N RIGHT TO ANDERSON ROAD, LEFT TO OLD MAIN ROAD I SHOPPING CENTRE AND RETURN THE SAME ROUTE T IT TO ANDERSON ROAD, LEFT TO OLD MAIN ROAD, RIGI OAD LEFT TO PAVILION SHOPPING CENTRE AND RETUR	O PINETOWN HILL STREET TAXI RANK. HT TO STAPLETON ROAD, LEFT TO M13, INTO

		transport Department: Transport Province of KwaZulu-Natal		GAZETTE LGKZNG34-2023-NOV REGION: ALL
1)	Application Num	ber: APP0159372	2)	Gazette Number: LGKZNG34-2023-NOV
3)	Applicant: S FUI ID NO. 92070709 Association: NC	74086	4)	Applicant Address: PO BOX 701 ULUNDI 3838
5)	Existing Licence ID NO. NOT APP	• Holder: NOT APPLICABLE LICABLE	6)	Existing Licence Holder Address: NOT APPLICABLE
7)	Type of applicat	ion: NEW OPERATING LICENCE	8)	Operating Licence Number: NOTAVAILABLE
9)	Vehicle Type: O	THER	10)	1 X 0 (SEATED)
11)	Region: ZULULA	ND		
12.1	FUNEKA RESIDE THE VEHICLE ST AND PICK UP 2 L UNNAMED ROAD UNNAMED ROAD UNNAMED ROAD PROCEED STRA STRAIGHT THEN UMKHULUTSHAH TURN KING DINU TO JOIN KING ZI PRTNCE DABUL STREET PROCE STREET PROCE STREET PROCE PROCEED TO PT	EARNERS PROCEED TO KHUMALO RESIDENCE AND PI PROCEED TO MKHIZE RESIDENCE AND PICK UP 2 LEA PROCEED STRAIGHT AT GAMEDE RESIDENCE PICK U IGHT AT T-JUNCTION TURN LEFT TO JOIN UNNAMED R ITURN LEFT TO JOIN P734 PROCEED STRAIGHT PASS TO VE ROAD PROCEED STRAIGHT AT T-JUNCTION TURN RI IZULU HIGHWAY PROCEED AT THE CROSS ROADS TUP WELITHINI STREET PROCEED STRAIGHT TILL I REACH M MMANZI S.P SCHOOL AND DROP OFF 3 LEARNERS PRO ED STRAIGHT TILL I REACH KING SHAKA STREET PRO ED THEN TURN LEFT TO JOIN UKHANGELA STREET PRO RINCESS PHUMZILE PRIMARY SCHOOL AND DROP OFF	REA TURN F CK UP 3 LEA RNERS PRO P 3 LEARNEF DAD PROCEE FHE CROSS F IGHT TO JOIN IN RIGHT TO IBHASOBHEI CEED STRAIG CEED STRAIG OCEED STRAIG 7 LEARNERS	IGHT TO JOIN UNNAMED ROAD PROCEED TO ZIKHALI RESIDENCE RNERS PROCEED STRAIGHT AT T-JUNCTION TURN LEFT TO JOIN CEED STRAIGHT AT THE CROSS ROADS TURN RIGHT TO JOIN IS PROCEED TO NGCOBO RESIDENCE AND PICK UP 5 LEARNERS D STRAIGHT AT T-JUNCTION TURN RIGHT TO JOIN L42L PROCEED ROADS PROCEED STRAIGHT AT T-JUNCTION TURN LEFT TO JOIN I PRINCESS MAGOGO STREET PROCEED AT THE CROSS ROADS JOIN PRINCE MANGOSUTHU STREET PROCEED THE TURN LEFT I I PRIMARY SCHOOL AND DROP OFF 5 LEARNERS PROCEED TO GHT AT T-JUNCTION TURN RIGHT TO JOIN KING SOLOMON HT AT T-JUNCTION TURN LEFT TO JOIN SUTHU STREET IGHT AT T-JUNCTION TURN LEFT TO JOIN SUTHU STREET

	transport Department: Transport Province of KwaZulu-Natal		GAZETTE LGKZNG34-2023-NOV REGION: ALL
1)	Application Number: APP0159376	2)	Gazette Number: LGKZNG34-2023-NOV
3)	Applicant: ST ZUMA ID NO. 9701190377089 Association: NOT AVAILABLE	4)	Applicant Address: PO BOX 7119 ULUNDI 3838
5)	Existing Licence Holder: NOT APPLICABLE ID NO. NOT APPLICABLE	6)	Existing Licence Holder Address: NOT APPLICABLE
7)	Type of application: NEW OPERATING LICENCE	8)	Operating Licence Number: NOTAVAILABLE
9)	Vehicle Type: OTHER	10)	1 X 0 (SEATED)
11)	Region: ZULULAND		
12.1	PICK UP 2 LEARNERS PROCEED TO MZULWINI RESIDENCE AND P PROCEED TO BUTHELEZI RESIDENCE AND PICK UP 3 LEARNERS I HOUSE NO.K1012 AND PICK UP 4 LEARNERS PROCEED TO HOUSE	URN LEFT TO JOIN ICK UP 3 LEARNEF PROCEED THEN TI E NO.K1025 AND PI PRINCESS MALLI ENI PRIMARY SCH STREET PROCEED ILA STREET PROCE OFF 4 LEARNERS N DOCTOR DENNI A U-TURN PROCEI TION TURN RIGHT TO JOIN UNNAMED ROAD F	ICK UP 3 LEARNERS PROCEED STRAIGHT AT T-JUNCTION TURN PROCEED STRAIGHT AT THE CROSS ROADS TURN RIGHT TO JOIN IOOL PROCEED AT T-JUNCTION TURN RIGHT TO JOIN KING) AT T-JUNCTION TURN LEFT TO JOIN DOCTOR DENNIS MADIDE EED STRAIGHT THEN TURN LEFT TO JOIN USUTHU STREET S MAKE A U-TURN PROCEED THEN TURN LEFT TO RE-JOIN S MADIDE STREET PROCEED THEN TURN LEFT TO RE-JOIN S MADIDE STREET PROCEED STRAIGHT TILL I REACH ED AT T-JUNCTION TURN RIGHT TO JOIN UNNAMED ROAD TO JOIN UNNAMED ROAD PROCEED THEN TURN LEFT TO JOIN I KING DINUZULU HIGHWAY PROCEED STRAIGHT AT T-JUNCTION PROCEED TO MAHLABATHINI PRIMARY SCHOOL AND DROP OFF 5

	transport Department: Transport Province of KwaZulu-Natal		GAZETTE LGKZNG34-2023-NOV REGION: ALL			
1)	Application Number: APP0165986	2)	Gazette Number: LGKZNG34-2023-NOV			
3)	Applicant: BS MUNGWE ID NO. 6109225759086 Association: WEENEN & DISTRICT TAXI ASSOCIATION	4)	Applicant Address: PO BOX 121 WEENEN 3325			
5)	Existing Licence Holder: NOT APPLICABLE ID NO. NOT APPLICABLE	6)	Existing Licence Holder Address: NOT APPLICABLE			
7)	Type of application: NEW OPERATING LICENCE	8)	Operating Licence Number: NOTAVAILABLE			
9)	Vehicle Type: MINIBUS	10)	1 X 15 (SEATED) + 0 (STANDING)			
11)	Region: UTHUKELA					
12.1	2202DU2202C710052756 - WEENEN TO GREYTOWN WEENEN TAXI RANK TURN RIGHT INTO VALLEY STREET, TURN LEFT IN LEFT ON R74, PROCEED ON R74 TO GREYTOWN, PROCEED ALONG DU ALONG FORWARD ROUTE IN REVERSE 2202DU2202DU00052758 - WEENEN TAXI RANK TO COLENSO TAXI RAN	JRBAN STREE				
	TURN RIGHT INTO VALLEY STREET, TURN LEFT INTO BOSHOFF STREE PROCEED ON R74 TO COLENSO, TURN RIGHT INTO SIR GEORGE STRE ALONG FORWARD ROUTE IN REVERSE.	ET, TURN RIG	HT INTO ANDRIES PRETORIUS STREET, TURN RIGHT INTO R74, CEED TO COLENSO TAXI RANK, OFF LOAD, LOAD AND RETURN			
12.3	2202DU2202DU00052759 - WEENEN TAXI RANK TO SAHLUMBE TAXI RAI TURN RIGHT INTO VALLEY STREET, TURN RIGHT INTO PATTERSON ST ROAD, TURN RIGHT TO SAHLUMBE TAXI RANK, OFF LOAD, LOAD AND F	REET, TURN	RIGHT INTO D280 NKASENI ROAD, TURN LEFT INTO D281 - TUGELA			
12.4	2202DU2202DU00052761 - WEENEN TAXI RANK TO TUGELA – FERRY TA TURN RIGHT IN VALLEY STREET, TURN RIGHT INTO PATTERSON STRE OFF LOAD, LOAD AND RETURN ALONG FORWARD ROUTE IN REVERSE	ET, TURN RI	GHT INTO D280 – NKASENI ROAD, PROCEED TO TUGELA FERRY.			
12.5	2202DU2202DU00052762 - WEENEN TAXI RANK TURN LEFT INTO VALLE RANK. OFF LOAD AND RETURN	Y STREET AN	ID PROCEED STRAIGHT TO THE KWA-NOBAMBA LOCATION TAXI			
12.6	2202DU2202DU00052766 - WEENEN TAXI RANK TO MNGWENYA TAXI RANK TURN LEFT INTO VALLEY STREET, TURN RIGHT INTO BELL STREET, TURN RIGHT INTO RETIEF STREET, PROCEED OVER THE BRIDGE, OVER THE R74, GOSS R74 BAND, PROCEED THE ROAD D176, RUNNING TO MNGWENYA TAXI RANK, OFF LOAD, LOAD AND RETURN ALONG THE FORWARD ROUTE IN REVERSE.					
12.7	2202DU2202DU00052769 - WEENEN TAXI RANK TO MHLUMAYO TAXI RA TURN RIGHT INTO VALLEY STREET, TURN RIGHT INTO PATTERSON ST ROAD, TURN LEFT INTO MKHALANDODA ROAD, TURN LEFT INTO MHLU	REET, TURN				
12.8	2202DU2202DU00052770 - WEENEN TAXI RANK TO LADYSMITH TURN R INTO ANDRIES PRETORIUS STREET, TURN RIGHT ON R74 PROCEED TO FROM THE R103 TO N11- NEWCASTLE ROAD, TURN RIGHT TO ALEXAND	IGHT INTO V	ALLEY STREET, TURN LEFT INTO BOSHOFF STREET, TURN RIGHT T COLENSO TURN RIGHT ON THE R103 TO LADYSMITH TURN LEFT			
12.9	FROM THE R103 TO N11- NEWCASTLE ROAD, TURN RIGHT TO ALEXANDRA STREET TAXTRANK. 2202DU2202EN00052757 - WEENEN TAXTRANK TO ESTCOURT TAXTRANK TURN LEFT INTO VALLEY STREET, TURN RIGHT INTO BELL STREET, TURN RIGHT INTO RETIEF STREET, TURN RIGHT INTO ANDRIES PRETORIUS STREET, TURN RIGHT INTO R74, PROCEED ALONG R74 TO ESTCOURT BRANCH, TURN LEFT ONTO P13, TURN LEFT ONTO R103, PROCEED ALONG R103, INTO HARDING STREET, TURN RIGHT INTO ALEXANDRA STREET, TURN LEFT INTO ESTCOURT TAXTRANK, OFF LOAD, LOAD AND RETURN ALONG FORWARD ROUTE IN REVERSE.					

		transport Department:		GAZETTE LGKZNG34-2023-NOV
4		Transport Province of KwaZulu-Natal		REGION: ALL
1)	Application Nun	nber: APP0165988	2)	Gazette Number: LGKZNG34-2023-NOV
3)	Applicant: BS M ID NO. 83082953 Association: WE		4)	Applicant Address: P.O BOX 121 WEENEN 3325
5)	Existing Licence ID NO. NOT APF	e Holder: NOT APPLICABLE PLICABLE	6)	Existing Licence Holder Address: NOT APPLICABLE
7)	Type of applicat	ion: NEW OPERATING LICENCE	8)	Operating Licence Number: NOTAVAILABLE
9)	Vehicle Type: M	INIBUS	10)	1 X 15 (SEATED) + 0 (STANDING)
11)	Region: UTHUK	ELA		
12.1	2202DU2202C71	0052756 - WEENEN TO GREYTOWN		
	LEFT ON R74, PI			F STREET, TURN RIGHT INTO ANDRIES PRETORIUS STREET, TURN ET, TO GREYTOWN TAXI RANK: OFFLOAD, LOAD AND RETURN
12.2	2202DU2202DU0	0052758 - WEENEN TAXI RANK TO COLENSO TAXI RAN	IK.	
	PROCEED ON R			HT INTO ANDRIES PRETORIUS STREET, TURN RIGHT INTO R74, CEED TO COLENSO TAXI RANK, OFF LOAD, LOAD AND RETURN
12.3	2202DU2202DU0	0052759 - WEENEN TAXI RANK TO SAHLUMBE TAXI RA	NK VIA TUGE	LA ESTATE.
		TO VALLEY STREET, TURN RIGHT INTO PATTERSON ST GHT TO SAHLUMBE TAXI RANK, OFF LOAD, LOAD AND		RIGHT INTO D280 NKASENI ROAD, TURN LEFT INTO D281 - TUGELA NG FORWARD ROUTE IN REVERSE.
12.4	2202DU2202DU0	0052761 - WEENEN TAXI RANK TO TUGELA – FERRY TA	AXI RANK	
	OFF LOAD, LOAI	O AND RETURN ALONG FORWARD ROUTE IN REVERSE	E	GHT INTO D280 – NKASENI ROAD, PROCEED TO TUGELA FERRY.
12.5	2202DU2202DU0 RANK. OFF LOA		EY STREET AI	ND PROCEED STRAIGHT TO THE KWA-NOBAMBA LOCATION TAXI
12.6	2202DU2202DU0	0052766 - WEENEN TAXI RANK TO MNGWENYA TAXI R	ANK	
				NTO RETIEF STREET, PROCEED OVER THE BRIDGE, OVER THE R74, OFF LOAD, LOAD AND RETURN ALONG THE FORWARD ROUTE IN
12.7	2202DU2202DU0	0052769 - WEENEN TAXI RANK TO MHLUMAYO TAXI RA	ANK	
	ROAD, TURN LE	FT INTO MKHALANDODA ROAD, TURN LEFT INTO MHLU	JMAYO ROAD	,
12.8	INTO ANDRIES F		COLENSO A	ALLEY STREET, TURN LEFT INTO BOSHOFF STREET, TURN RIGHT AT COLENSO TURN RIGHT ON THE R103 TO LADYSMITH TURN LEFT TAXI RANK.
12.9	2202DU2202EN0	0052757 - WEENEN TAXI RANK TO ESTCOURT TAXI RA	NK	
	STREET, TURN I R103, INTO HAR	RIGHT INTO R74, PROCEED ALONG R74 TO ESTCOURT	BRANCH, TU	ITO RETIEF STREET, TURN RIGHT INTO ANDRIES PRETORIUS IRN LEFT ONTO P13, TURN LEFT ONTO R103, PROCEED ALONG INTO ESTCOURT TAXI RANK, OFF LOAD, LOAD AND RETURN

		transport Department: Transport Province of KwaZulu-Natal		GAZETTE LGKZNG34-2023-NOV REGION: ALL
1)	Application Nun	ber: APP0165649	2)	Gazette Number: LGKZNG34-2023-NOV
3)	Applicant: EC M ID NO. 60090908 Association: RIG		4)	Applicant Address: PO BOX 140 RICHMOND 3780
5)	Existing Licence ID NO. NOT APF	B Holder: NOT APPLICABLE	6)	Existing Licence Holder Address: NOT APPLICABLE
7)	Type of applicat	ion: NEW OPERATING LICENCE	8)	Operating Licence Number: NOTAVAILABLE
9)	Vehicle Type: M	INIBUS	10)	1 X 15 (SEATED) + 0 (STANDING)
11)	Region: UMGUN	IGUNDLOVU		
	ALTERNATIVE R : DURBAN TO RIC	HMOND OUTBOUND: FROM DURBAN, N3, P338 ,N	PTSONE STREET, M /IR5 ,DURBAN ROAI	IR5, P338, M13,OLD MIAN ROAD, CROMPTON ROAD, M13, N3. D, CHILLEY STREET, NELSON STREET.
		ONLY DROPPING-OFF OF PASSENGERS IS PERI 144132 - RICHMOND TO IXOPO.	MITTED IN PINETOW	VN, PICKING-UP OF PASSENGERS IS NOT PERMITTED.
12.2	FROM RICHMON	ID RANK NO2-NELSON (KPX0023) ROUTEVIA NEL DM IXOPO ROUTE VIA MR5, SHEPSTONE, CHILL		
2.3		051081 - RICHMOND TO PIETERMARITZBURG	ET, NELSON TO AN	CIMOND HANK NO.NELSON (KF X0023).
	ROAD, COLLEGE (SYMMONS) CER .FROM:PROFES	EROAD, WEST STREET, LANGALIBALELE (LONGN ITRE TAX TERMIANL (KPC0093) SOR NYEMBEZI (SYMMONS)CENTRE TAXI TERMI AD, REGGIE HADEBE (RICHMOND) ROAD, MR5, L	MARKET) STREET, (NAL(KPC0093),PIET	AN ROAD, MR5, REGGIE HADEBE(RICHMOND)ROAD, ALEXANDRA CHURCH STREET, BOSHOFF STREET TO PROFESSOR NYEMBEZI "ERMARITZ, CHIEF ALBERT LUTHULI (COMMERCIAL) STREET, ILLEY STREET, NELSON STREET TO RICHMOND RANK NO.2 ?
12.4	INBOUND: FROM RICHMON TO ESTON RAN OUTBOUND:FRO	K OFF P489 (KPX0022).		I STREET, CHILLEY STREET, SHEPSTONE STREET, MR5, P24,P21 MR5, SHEPSTONE STREET, CHILLEY STREET, NELSON STREET TO
12.5		051080 - MASANGAZANE TO RICHMOND.		
		I MASANGAZANE – P121/D388 (KPX0025) ROUTE ANK NO.1-OFF SHEPSTONE STREET (KPX0023).		IEPSTONE
	OUTBOUND: FR (KPX0025).	OM RICHMOND RANK NO.1-OFF SHEPSTONE STR	REET (KPX0023) RO	UTE PASSING SHEPSTONE, P121 TO MASANGAZANE – P121/D388
12.6	2206A02206A000 INBOUND FROM: GENGES OUTBOUND			RICHMOND RANK NO.1 SHEPSTONE STREET (KPX0024). SHEPSTONE STREET, MR5, P121, D684 TO GENGESHE.
12.7		051084 - MAGODA TO RICHMOND. I MAGODA ROUTE - PASSING: D1231, D1229, SHE	PSTONE STREET	TO RICHMOND RANK NO.1 SHEPSTONE STREET (KPX0024).
			(KPX0024) ROUTE	PASSING: SHEPSTONE STREET, D1229, D1231 TO MAGODA.
12.8	INBOUND FROM	051085 - NDALENI TO RICHMOND : NDALENI ROUTE - PASSING: D1229, SHEPSTON	E STREET TO RICH	IMOND RANK NO. 1-SHEPSTONE STREET (KPX0024).
	OUTBOUND FROM: RICHMOI TO NDALENI.	ND RANK NO. 1-SHEPSTONE STREET (KPX0024)	ROUTE - PASSING:	SHEPSTONE STREET, D1229
12.9	2206A02206A000	051086 - PHATHENI TO RICHMOND		
	INBOUND FROM			
	STREET.	PHATHENI TO RICHMOND HANK NO.2-NELSON S	5THEET (RF X0020),	D59, MR5, SHEPSTONE STREET, CHILLEY STREET, NELSON



transport

Department: Transport **Province of KwaZulu-Natal**

GAZETTE LGKZNG34-2023-NOV REGION: ALL

12.10 2206A02206A000051087 - SIMOZOMENI TO RICHMOND.

1	2.10	
		INBOUND: FROM SIMOZOMENI ROUTE - PASSING D1230, D1229, SHEPSTONE STREET TO RICHMOND RANK NO.1-SHEPSTONE STREET (KPX0024).
		OUTBOUND: FROM RICHMOND RANK NO.1-SHEPSTONE STREET (KPX0024) ROUTE - PASSING: SHEPSTONE STREET, D1229, D1231, D1230 TO SIMOZOMENI.
1:	2.11	2206A02206A000051088 - NHLAZUKA TO RICHMOND
		FROM NHLAZUKA, D274,MR5, SHEPSTONE STREET, CHILLEY STREET, NELSON STREET TO RICHMOND RANK NO.2-NELSON STREET (KPX0023) FROM: RICHMOND RANK NO.2-NELSON STREET (KPX0023), CHILLEY STREET, SHEPSTONE STREET, MR5, D274 TO NHLAZUKA.

		transport		GAZETTE
9		Department:		LGKZNG34-2023-NOV
- 4		Transport		REGION: ALL
	ALL STREET	Province of KwaZulu-Natal		REGION: ALL
1)	Application Nur	nber: APP0165647	2)	Gazette Number: LGKZNG34-2023-NOV
3)	Applicant: JM N		4)	Applicant Address:
	ID NO. 60051054	495082 ABANANGO TAXI ASSOCIATION		P O BOX 107 DENNY DALTON
	ASSociation. Dr			3837
5)	Existing Licenc ID NO. 4408305	e Holder: ZZ MAKHOBA 145089	6)	Existing Licence Holder Address: P O BOX 28 BABANANGO 3850
7)	Type of application	tion: NORMAL TRANSFER	8)	Operating Licence Number: LGKZN0803001625
9)	Vehicle Type: N		10)	1 X 15 (SEATED) + 0 (STANDING)
3) 11)	Region: ZULUL/		10)	
12.1		0047972 - BABANANGO TO DUNDEE		
	FROM BABANAN		NQUTHU, R68 WHIC	CH JOINS WITH R33 AND PROCEED TO DUNDEE TAXI RANK AND
12.2		10047973 - BABANANGO TO MANDINI		
		NGO TAXI RANK ALONG R34 JOINING WITH R66 T URN ALONG THE SAME ROUTE.	HROUGH ESHOWE	, GINGINDLOVU BECOMING R102 ONTO P415 TO MANDINI TAXI
12.3	2207FP2207EP1	0047975 - BABANANGO TO NKANDLA		
		NGO TAXI RANK, ALONG R34 TO JOIN WITH P225	ALONG P225 TO R6	88,P226 TO ITS JUNCTION WITH P50 TO NKANDLA TAXI RANK AND
12.4	2207FP2207J510	0047976 - BABANANGO TO VRYHEID		
		NGO TAXI RANK,ALONG P573 TO R34 NORTH, P47 N STREET TO RANK AND RETURN ALONG THE SA		PLAZA RANK STRETCH CRESCENT, MARKET STREET, TRECHT
12.5	2207FP2206Y41	0047977 - BABANANGO TO MELMOTH		
	FROM BABANAN	NGO TAXI RANK, ALONG P573 TO R34 SOUTH TO	MELMOTH TAXI RA	NK AND RETURN ALONG THE SAME ROUTE.
12.6	2207FP2206YW0	00047978 - BABANANGO TO MAHLABATHINI		
		NGO TAXI RANK, ALONG P573 TO R34 TO JOIN JU ILABATHINI AND RETURN ALONG THE SAME ROU		INTO ULUNDI AND PROCEED ONTO P52/1 TO ITS JUNCTION WITH FROM ULUNDI OR FROM MAHLABATHINI.
12.7	2207FP2207FQ0	0047979 - BABANANGO TO NQUTHU		
	FROM BABANAN ROUTE.	NGO TAXI RANK, ALONG ROAD P573,R34 SOUTH,	P250 BECOMING R	58 ALONG R68 DIRECT TO NQUTHU AND RETURN ALONG THE SAME
12.8	2207FP11008Z1	0047980 - BABANANGO TO JOHANNESBURG		
	BALFOUR TO TH	NGO TAXI RANK ,ALONG P573,R34 PAST VRYHEIE HE JUNCTION WITH N11 WITH THE N3 COMING IN T, TO PLEIN STREET RANK AND RETURN ALONG	PAST HEIDELBER	RECHT JOINING THE N11 NORTH, VOLKRUST, STANDERTON, 3,M2 OFF-RAMP TO HARROW ROAD, ANDERSON STREET, VON : IN THE RESERVE DIRECTION.
12.9	2207FP12059J10	0047981 - BABANANGO TO JOHANNESBURG		
	N11 TO VOLKSF	NGO ALONG R68 THROUGH NQUTHU, BLOOD RIV RUST TO R23 ALONG R23 INTO N3, BYPASS HEIDI LONG THE SAME ROUTE.	/ER AND INTO AND ELBERG TO M2 TO I	ALONG THE R34, BYPASS UTRECHT, NEWCASTLE, RIGHT INTO THE HARROW ROAD, TO BREE STREET, TO PLEIN STREET TAXI RANK
12.10	2207FP2207XJ1	0047971 - BABANANGO TO EMPANGENI		
		NGO TAXI RANK ALONG P250 OF,R34 ADJOIN R66 LONG THE SAME ROUTE.	5 TURN LEFT INTO 2	230 AND PROCEED TO EMPANGENI A-RANK AND RETURN TO

	199			
1		transport		GAZETTE
9		Department: Transport		LGKZNG34-2023-NOV
4	AND AND A DESCRIPTION OF A DESCRIPTION O	Province of KwaZulu-Natal		REGION: ALL
1)	Application Nur	nber: APP0165283	2)	Gazette Number: LGKZNG34-2023-NOV
3)	Applicant: SP N		4)	Applicant Address:
	ID NO. 92052550 Association: Pll	ISAUSS ESANG RIVER TRANSPORT SERVICES		6 LOCH LEMOND PALM LAKES ESTATE
				TINLEY MANOR 4392
5)	Existing Licence	e Holder: BJ NDLOVU	6)	Existing Licence Holder Address: 6 LOCH LEMOND
	ID NO. 00092050	000065		PALM LAKES ESTATE
				TINLEY MANOR 4392
7)	Type of applicat	tion: DECEASED TRANSFER AND NEW OPERATING	8)	Operating Licence Number: 1261769
9)	Vehicle Type: M		10)	1 X 9-16 (SEATED) + 0 (STANDING)
11)	Region: GREAT			
12.1	2206LS2206LS00	0054209 - UMDLOTI TO DURBAN		
	ON-RAMP M4 SC		USE RO.	AD, LEFT TANNAGER WAY, LAGOON DRIVE, LIGHTHOUSE ROAD
				STREET, RIGHT WARWICK AVENUE, RIGHT ALICE STREET, RIGHT REET, RIGHT OLD FORT ROAD, LEFT M4, HENCE ALONG THE SAME
12.2		VERSE DIRECTION.		
12.2			עבם סג	DAD. STIFANOT ROAD 20214. PYTHON ROAD, WOODPECKER ROAD
	TO ROAD M27, N		RIGHT I	TO ORDINANCE ROAD, INTO LEOPOLD STREET, RIGHT INTO
		MON ROAD 2028, CROCODILE ROAD, PLUM STREET 20108, C		LOVISA ROAD, ROAD 20214, STIFANOT ROAD, ROAD 20114, LILLY TO M4 OFF – RAMP SOUTH ALONG M4 TO -
	UMHLANGA ROO ROAD M4 SOUT		LIGHTH	OUSE ROAD, TANNAGER WAY, LAGOON DRIVE, LIGHTHOUSE
	SECOND ALTER	RNATIVE.		
	AVENUE, RIGHT		M4 INTO	IE, AND TURN AROUND AT THE TAXI RANK ON ARMSTRONG STANGER STREET, RIGHT ORDINANCE ROAD, INTO LEOPOLD ET, LEFT INTO PRINCE ALFRED STREET TAXI RANK.
	RETURN ROUTE	Ξ.		
		EDWARD STREET, LEFT INTO FIELD STREET, RIGHT INTO OL FERNATIVES SET OUT ABOVE IN REVERSE.	D FORT	ROAD, LEFT INTO STANGER STREET INTO M4 AND PROCEED
12.3	2206LS2206LS00	0054211 - WATERLOO TO VERULAM		
	RÓAD TO M27 A (B). FROM APPF	LONG M27 TO THE TAXI RANK IN IRELAND STREET AND RET	URN AL	250, ROAD 2026, LOVISA ROAD, 2028, CROCODILE ROAD, PLUM
	FIRST ALTERNA	TIVE		
		THE ROUTES AS SET OUT IN PARAGRAPHS (A) AND (B) ALON RELAND STREET TAXI RANK AND RETURN ALONG THE SAMI		TO LOTUS ROAD, TEMPLE VALLEY, GARLAND STREET, MOSS
	SECOND ALTER	NATIVE		
		ANK PROCEED TO SOUTH RIDGE, WATERLOO MPA WAYBRI	DGE, M	27 TO WATERLOO.
12.4		0054212 - WATERLOO TO PHOENIX PLAZA		
	RÓAD TO M27 T			ER ROAD, STIFANAT ROAD 20214, PYTHON ROAD, WOODPECKER Y, PROCEED ALONG PHOENIX HIGHWAY TO PHOENIX PLAZA TAXI
	20113, LEMON F	OVED TAXI RANK IN MDENI ROAD, CROCODILE ROAD, TO RO ROAD 2028, CROCODILE ROAD, PLUM STREET ON M27 TO M4 NG PHOENIX P1929 TAXI RANK AND RETURN ALONG THE SAI	I ON RA	
12.5	2206LS2206LS00	0054213 - PIESANG TO KWAMASHU STATION		
		I ROAD 108466 (NEW ROAD) LEFT INTO ITHENDELE DRIVE IN AAD TO RANK AND RETURN ALONG THE SAME ROUTE.	ΤΟ ΝΥΑ	LA ROAD, LEFT INTO SIBISI ROAD, RIGHT BHEJANE ROAD, RIGHT

		transport Department: Transport Province of KwaZulu-Nata	GAZETTE LGKZNG34-2023-NOV REGION: ALL
12.6	2206LS2206LS00	054214 - PIESANG TO DURBAN	
			Y ROAD, LEFT NTUZUMA ACCESS ROAD BECOMING ROAD 102 UMNGENI ROAD, SOLDIERS WAY REET, LEFT INTO LEOPOLD STREET TO CENTENARY ROAD RANK.
	OFF RAMP WITH	INANDA RÒAD, LEFT M21 INANDA RO	NY ROAD, LEFT NTUZUMA ACCESS ROAD RIGHT BECOMING R102, M25, RIGHT ALONG N2 TO N2 AD THROUGH SPRINGFIELD PARK, RIGHT NORTH COAST ROAD, BECOMING UMNGENI ROAD, FENARY ROAD TAXI RANK. (NO PICKING UP OF PASSENGERS ALONG UMNGENI ROAD).
	OFF RAMPWITH	M21 AND UMNGENI LEFT M19, INTO L LEFT INTO LEOPOLD STREET, WARWI	NY ROAD LEFT NTUZUMA ACCESS ROAD BECOMING ROAD 102 M25, RIGHT N2 ALONG N2 TO ITS MNGENI M19 CONNAUGHT BRIDGE, UMNGENI ROAD SOLDIERS WAY TAXI RANK, RIGHT INTO CK AVENUE TO CENTENARY ROAD TAXI RANK.(NO PICKING UP OF PASSENGERS ALONG
12.7	2206LS2206LS00	054216 - CHARTER SERVICE	
	FROM PIESANG	TAXI RANK TO POINT WITHIN THE PR	DVINCE OF KZN ONLY NO PICKING UP OR SETTING DOWN OF PASSENGERS EN ROUTE.

This gazette is also available free online at www.gpwonline.co.za

	transport		GAZETTE
- 9	Department:		LGKZNG34-2023-NOV
-	Transport Province of KwaZulu-Natal		REGION: ALL
1)	Application Number: APP0165281	2)	Gazette Number: LGKZNG34-2023-NOV
3)	Applicant: SP NDLOVU	4)	Applicant Address:
	ID NO. 9205255084085 Association: AMAOTI TAXI OWNERS ASSOCIATION		6 LOCH LEMOND PALM LAKES ESTATE TINLEY MANOR 4392
5)	Existing Licence Holder: BJ NDLOVU ID NO. 6009205668085	6)	Existing Licence Holder Address: 6 LOCH LEMOND PALM LAKES ESTATE TINLEY MANOR 4392
7)	Type of application: DECEASED TRANSFER AND NEW OPERATING LICENCE AND CONVERSION	G 8)	Operating Licence Number: 1354752
9)	Vehicle Type: MINIBUS TAXI	10)	1 X 9-16 (SEATED) + 0 (STANDING)
11)	Region: GREATER NORTH		
12.1	2206RT2206LS00053486 - AMAOTI TO DURBAN FROM ANY OF THE INNER CIRCLE POINTS/RANKS (INTERNAL) ON ROAD LEFT INTO MR93, INTO KWAMASHU HIGHWAY (M25), INTO NORTH COAS' QUEEN STREET, RIGHT INTO FIELD STREET AND PROCEED TO SOLDIEF WARWICK AVENUE, INTO CENTENARY ROAD AND PROCEED TO CENTEN	T ROAD (R1 R'S WAY TAX	02), INTO UMGENI ROAD – (INTO SOLDIER'S WAY, RIGHT INTO KI RANK), OR RIGHT INTO LEOPOLD STREET, RIGHT INTO
	ALTERNATIVE ROUTE ALONG THE ABOVE ROUTE INTO KWAMASHU HIGHWAY (M25), TURN RIG ALONG THE N3, INTO OLD DUTCH ROAD, - (LEFT INTO CENTENARY ROAI RIGHT INTO SOLDIER'S WAY, RIGHT INTO SOLDIER'S WAY TAXI RANK).		
	ALTERNATIVE ROUTE ALONG ROUTE (1) ABOVE, INTO KWAMASHU HIGHWAY (M25), TURN RIGI OFF-RAMP TO INANDA ROAD (M21), INTO SEA COW LAKE ROAD, RIGHT I ROAD (M21), ALONG THE OFF-RAMP, LEFT INTO UMGENI ROAD (M19), AL OR CENTENARY ROAD TAXI RANK USING ROUTE (1) ABOVE.	NTO NORTH	COAST ROAD, OR, TURN LEFT INTO THE OFF-RAMP TO INANDA
	FROM OHLANGE CASH AND CARRY ON WESTHAM DRIVE, ALONG THE R THE ROAD WHICH GOES PASS OHLANGE HIGH SCHOOL ON THE SOUTH OF THE ROUTES DETAILED ABOVE.		
	RETURN ROUTE: DURBAN TO AMAOTI FROM SOLDIER'S WAY TAXI RANK INTO FIELD STREET, INTO ALBERT ST HIGHWAY (M25), ALONG M25, INTO MAIN ROAD 93, ALONG MR93, TURN F PROCEED TO ANY OF THE INNER CIRCLE POINTS OR INFORMAL RANKS LANGALIBALELE SCHOOL ON THE FORWARD JOURNEY AND FROM SET	RIGHT INTO	D403, ALONG D403 PASSING LANGALIBALELE SCHOOL, AND D403 (MFEKA'S KRAAL). RESTRICTED FROM PICKING UP AT KWA
	ALTERNATIVE ROUTE FROM SOLDIER'S WAY TAXI RANK INTO FIELD STREET, LEFT INTO LEOP N3 WESTERN FREEWAY, ALONG THE N3, LEFT INTO THE ON-RAMP TO T HIGHWAY (MR25), INTO MR93, AND CONTINUE AS PER THE RETURN ROU RETURN ROUTE	HE N2, INTO	N2, ALONG THE N2, LEFT INTO THE OFF-RAMP TO KWAMASHU
	FROM CENTENARY ROAD TAXI RANK, RIGHT INTO MARKET ROAD LEFT NORTH COAST ROAD, INTO KWAMASHU HIGHWAY (M25), INTO MR93 AN		
12.2	2206RT2206L500053487 - AMAOTI TO DURBAN CBD FROM ANY OF THE INNER CIRCLE POINTS / INFORMAL RANKS (AMAOTI), SCHOOL, LEFT INTO MAIN ROAD 93, ALONG MR93, INTO KWAMASHU HIG INTO UMGENI ROAD, LEFT INTO ARGYLE ROAD, RIGHT INTO BRICKHILL I TURN RIGHT INTO BAY TERRACE, RIGHT INTO STANGER STREET, LEFT STREET, RIGHT INTO FIELD STREET - (AND PROCEED TO SOLDIER'S WA AVENUE, INTO CENTENARY ROAD AND PROCEED TO CENTENARY ROAD	HWAY (M29 Road, Into Into Ordn Ntaxi Ran	5), INTÓ NORTH COAST ROAD (R102), ALONG NORTH COAST ROAD) POINT ROAD, OFF-LOADING PASSENGERS ALONG POINT ROAD, ANCE ROAD, LEFT INTO SOLDIER'S WAY, RIGHT INTO QUEEN IK, OR, LEFT INTO LEOPOLD STREET, RIGHT INTO WARWICK
12.3	2206RT2206LS00053488 - AMAOTI TO MOUNT EDGECOMBE FROM ANY OF THE INNER CIRCLE POINTS / INFORMAL RANKS (AMAOTI) LANGALIBALELE SCHOOL, TURN LEFT INTO MAIN ROAD 93, INTO KWAM/ N2, TURN LEFT INTO M41 OFF-RAMP, LEFT INTO METROPOLITAN ROUTE	ASHU HIGH	WAY (M25), LEFT INTO THE ON-RAMP TO THE N2, LEFT ALONG THE
12.4	2206RT2206LS00053489 - 1. AMAOTI TO CROSS ROADS (KWAMASHU).		
	FROM AMAOTI (INNER CIRCLE POINTS), ALONG D403 PASS LANGALIBAL HIGHWAY (M25), TURN LEFT INTO THE OFF-RAMP TO MALANDELA ROAD		
	RETURN ROUTE 4		
	4.2. KWAMASHU CROSS ROADS TO AMAOTI		
	FROM KWAMASHU CROSS ROADS TAXI RANK (CORNER OF MALANDELA KWAMASHU HIGHWAY (M25), INTO MAIN ROAD 93, ALONG MAIN ROAD 93 AND PROCEED TO ANY OF THE INNER CIRCLE POINTS / INFORMAL RAN	3, TURN RIG	HT INTO D403, ALONG D403, PASSING LANGALIBALELE SCHOOL

		transport Department: Transport Province of KwaZulu-Natal	GAZETTE LGKZNG34-2023-NOV REGION: ALL
12.5	2206RT2206LS0	0053490 - AMAOTI TO BESTER'S TAXI RANK	
	HIGHWAY (M25)		ELANGALIBALELE SCHOOL, LEFT INTO MAIN ROAD 93, ALONG MR93, INTO KWAMASHU L PARK ROAD AND PROCEED ALONG THE ON-RAMP TO M25, TURN RIGHT INTO BESTER?S
	FROM BESTER' ALONG MR93, T	AXI RANK TO AMAOTI S TAXI RANK (CORNER INDUSTRIAL PARK F	ROAD / MR93), INTO INDUSTRIAL PARK ROAD, RIGHT INTO THE ON-RAMP TO MAIN ROAD 93, SSING LANGALIBALELE SCHOOL AND PROCEED TO ANY OF THE INNER CIRCLE POINTS /
		S TAXI RANK, RIGHT INTO INDUSTRIAL PAR	K ROAD, LEFT INTO FERNHAM DRIVE, LEFT INTO LENHAM DRIVE, LEFT INTO WESTHAM INER CIRCLE POINTS / INFORMAL RANKS ON ROAD D403 IN AMAOTI.
12.6	2206RT2206U20	0053491 - AMAOTI TO VERULAM	
	SCHOOL, LEFT R102, RIGHT IN	INTO MAIN ROAD 92, ALONG MR93 INTO KW	AL RANK, MFEKA'S KRAAL, ON ROAD D403, ALONG D403 PASSING LANGALIBALELE /AMASHU HIGHWAY, LEFT INTO THE ON-TAMP TO THE PROVINCIAL ROAD (R102), ALONG STREET, RIGHT INTO IRELAND STREET AND PROCEED TO AN APPROVED TAXI RANK ON
12.7	2206RT2206U80	0053492 - AMAOTI TO UMHLANGA ROCKS	
	DRIVE, LEFT IN THE ON-RAMP 1	TO LENHAM DRIVE, RIGHT INTO NORTHERN TO M41, ALONG M41, LEFT INTO THE OFF-R.	NKS ON ROAD D403 (MFEKA'S KRAAL), ALONG D403, TURNING LEFT JOINING WESTHAM I DRIVE, LEFT INTO PHOENIX HIGHWAY, ALONG PHOENIX HIGHWAY, TURNING RIGHT INTO AMP TO UMHLANGA ROCKS DRIVE (M12), LEFT INTO UMHLANGA ROCKS DRIVE, ALONG NAGER WAY AND PROCEED TO AN APPROVED TAXI RANK ON TANAGER WAY.
12.8	KZN601NS11697	7 - AMAOTI TO VERULAM	
	AN UNNAMED R RETURN AFTER ZONDI WAY PIC PASSENGERS, PASS SIPHESIH RETURN ON HIL PASSENGERS, PRIMARY SCHC UP PASSENGEF	OAD, TURN RIGHT TO D403, AND THEN TUF 0,8 KM TURN RIGHT TO D403, LEFT TO MTI RIGHT TO XOLANI MYEZA STREET, PICK UP LE SECONDARY SCHOOL, LEFT TO JABU NG TOP ROAD AND TURN RIGHT TO JABU NG RIGHT TO JABU NGCOBO DRIVE, RIGHT TO OL, PICK UP PASSENGERS, RIGHT TO JABU	MED ROAD, PASS KWAGINGA PRIMARY SCHOOL, PICK UP PASSENGERS AND RETURN ON IN RIGHT TO UNNAMED ROAD, PASS AMAOTI ISLAMI CENTRE, PICK UP PASSENGERS, IGHT TO UNNAMED ROAD, PASS AMAOTI ISLAMI CENTRE, PICK UP PASSENGERS, RIGHT TO NGCOBO STREET, PICK UP PASSENGERS, LEFT TO RAMBO KHOZA STREET PICK UP PASSENGERS, LEFT TO UKHOZI DRIVE BECOMING 20354 STREET, PICK UP PASSENGERS, GCOBO PICK UP AND PASSENGERS, RIGHT TO HILTOP ROAD, PICK UP PASSENGERS, ISCOBO DRIVE, RIGHT TO SPRING WOOD PICK UP PASSENGERS, INTO NO.4 AREA PICK UP BUFFELLS DRIVE PICK UP PASSENGER AND LEFT TO RIVERVIEW ROAD, PASS ZENZELENI J NGCOBO. LEFT TO UNNAMED ROAD, PICK UP PASSENGERS, AND RETURN ON D827, PICK ET SET DOWN PASSENGERS, LEFT TO MOSS STREET LEFT TO IRELAND STREET TAXI
	NOTE: IT WAS N	OTED THAT THE ASSOCIATION IS PICK UP	PASSENGERS ALONG THE ENTIRE ROUTE UNTIL THE DESTINATION.

	transport Department:		GAZETTE
And	Transport Province of KwaZulu-Natal		REGION: ALL
Application Num	iber: APP0165280	2)	Gazette Number: LGKZNG34-2023-NOV
ID NO. 92052550	84085	4)	Applicant Address: 6 LOCH LEMOND PALM LAKES ESTATE TINLEY MANOR 4392
		6)	Existing Licence Holder Address: 6 LOCH LEMOND PALM LAKES ESTATE TINLEY MANOR 4392
		8)	Operating Licence Number: 1355435
		10)	1 X 9-16 (SEATED) + 0 (STANDING)
FROM ANY OF T LEFT INTO MR93 QUEEN STREET, WARWICK AVEN	HE INNER CIRCLE POINTS/RANKS (INTERNAL) ON ROAD D40 ,, INTO KWAMASHU HIGHWAY (M25), INTO NORTH COAST R RIGHT INTO FIELD STREET AND PROCEED TO SOLDIER'S V UE, INTO CENTENARY ROAD AND PROCEED TO CENTENAR	DAD (R1 VAY TAX	102), INTO UMGENI ROAD – (INTO SOLDIER'S WAY, RIGHT INTO AXI RANK), OR RIGHT INTO LEOPOLD STREET, RIGHT INTO
ALONG THE ABC ALONG THE N3,	VE ROUTE INTO KWAMASHU HIGHWAY (M25), TURN RIGHT INTO OLD DUTCH ROAD, - (LEFT INTO CENTENARY ROAD AI		
ALONG ROUTE (OFF-RAMP TO IN ROAD (M21), ALC	1) ABOVE, INTO KWAMASHU HIGHWAY (M25), TURN RIGHT II IANDA ROAD (M21), INTO SEA COW LAKE ROAD, RIGHT INTO DNG THE OFF-RAMP, LEFT INTO UMGENI ROAD (M19), ALON	NORTH	TH COAST ROAD, OR, TURN LEFT INTO THE OFF-RAMP TO INANDA
THE ROAD WHIC	H GOES PASS OHLANGE HIGH SCHOOL ON THE SOUTH SID		
DURBAN TO AM FROM SOLDIER'S HIGHWAY (M25), PROCEED TO AM	AOTI S WAY TAXI RANK INTO FIELD STREET, INTO ALBERT STREE ALONG M25, INTO MAIN ROAD 93, ALONG MR93, TURN RIGH YY OF THE INNER CIRCLE POINTS OR INFORMAL RANKS ON	IT INTO ROAD [O D403, ALONG D403 PASSING LANGALIBALELE SCHOOL, AND D403 (MFEKA'S KRAAL). RESTRICTED FROM PICKING UP AT KWA
FROM SOLDIER' N3 WESTERN FF HIGHWAY (MR25 RETURN ROUTE	S WAY TAXI RANK INTO FIELD STREET, LEFT INTO LEOPOLE IEEWAY, ALONG THE N3, LEFT INTO THE ON-RAMP TO THE I), INTO MR93, AND CONTINUE AS PER THE RETURN ROUTE	N2, INTO 1 ABOV	O N2, ALONG THE N2, LEFT INTO THE OFF-RAMP TO KWAMASHU VE.
NORTH COAST F	ROAD, INTO KWAMASHU HIGHWAY (M25), INTO MR93 AND CO		
FROM ANY OF T SCHOOL, LEFT II INTO UMGENI RO TURN RIGHT INT STREET, RIGHT	HE INNER CIRCLE POINTS / INFORMAL RANKS (AMAOTI), ON NTO MAIN ROAD 93, ALONG MR93, INTO KWAMASHU HIGHW DAD, LEFT INTO ARGYLE ROAD, RIGHT INTO BRICKHILL ROA O BAY TERRACE, RIGHT INTO STANGER STREET, LEFT INT INTO FIELD STREET - (AND PROCEED TO SOLDIER'S WAY T.	ay (M25 D, Into D ordn Axi ran	25), INTO NORTH COAST ROAD (R102), ALONG NORTH COAST ROAD O POINT ROAD, OFF-LOADING PASSENGERS ALONG POINT ROAD, NANCE ROAD, LEFT INTO SOLDIER'S WAY, RIGHT INTO QUEEN NK, OR, LEFT INTO LEOPOLD STREET, RIGHT INTO WARWICK
FROM ANY OF T	HE INNER CIRCLE POINTS / INFORMAL RANKS (AMAOTI) ON SCHOOL, TURN LEFT INTO MAIN ROAD 93, INTO KWAMASH	U HIGH\	HWAY (M25), LEFT INTO THE ON-RAMP TO THE N2, LEFT ALONG THE
2206RT2206LS00	053489 - 1. AMAOTI TO CROSS ROADS (KWAMASHU).		
RETURN ROUTE	4		
4.2. KWAMASHU	CROSS ROADS TO AMAOTI		
KWAMASHU HIG	HWAY (M25), INTO MAIN ROAD 93, ALONG MAIN ROAD 93, TU	JRN RIG	GHT INTO D403, ALONG D403, PASSING LANGALIBALELE SCHOOL
	Antipelicant: SP NI ID NO. 92052550 Association: AM Existing Licence ID NO. 60092056 Association: AM Existing Licence ID NO. 60092056 Type of applicat LICENCE AND C Vehicle Type: MI Region: GREATE 2206RT2206LS00 FROM ANY OF T LEFT INTO MR93 QUEEN STREET, WARWICK AVEN ALTERNATIVE R: ALONG THE ABO PROM OHLANGE THE ROAD WHIC OF THE ROUTES RETURN ROUTE DURBAN TO AMU FROM OHLANGE THGHWAY (M25), PROCEED TO ANTO AMU ALTERNATIVE R: FROM SOLDIEF: NORTH COAST F HIGHWAY (M25), RETURN ROUTE ALANGALIBALELE NORTH COAS	Department: Transport Province of KwaZulu-Natal Application Number: APP0165280 Application Number: APP0165280 Application: SMAOTI TAXI OWNERS ASSOCIATION DI NO. 3025255084085 Association: AMAOTI TAXI OWNERS ASSOCIATION Existing Licence Holder: BJ NDLOVU DI NO. 6009205668005 Type of application: DECEASED TRANSFER AND NEW OPERATING LICENCE AND CONVERSION Vehicle Type: MINIBUS TAXI Region: GREATER NORTH Z206RT2206L500053486 - AMAOTI TO DURBAN FROM ANY OF THE INNER CIRCLE POINTS/RANKS (INTERNAL) ON ROAD DAG UEFT INTO MAGNING THE CIRCLE POINTS/RANKS (INTERNAL) ON ROAD DAG UEFT INTO MAGNING VAMASHU HIGHWAY (M25), INTO NORTH COAST RC QUEEN STREET, RIGHT INTO FIELD STREET AND PROCEED TO SOLDIER'S W WARWICK AVENUE, INTO CONTENTARANKS (INTERNAL) ON ROAD DAG QUEEN STREET, RIGHT INTO HELD STREET AND PROCEED TO CONTENAR ALTERNATIVE ROUTE ALONG THE RAOVE HOUTE INTO KWAMASHU HIGHWAY (M25), TURN RIGHT ALONG THE RAOVE HOUTE INTO KWAMASHU HIGHWAY (M25), TURN RIGHT ALONG THE RAOVE HOUTE INTO KWAMASHU HIGHWAY (M25), TURN RIGHT INTO SOLDIER'S WAY, RIGHT INTO SEA COW LAKE ROAD, RIGHT INTO ROAD (M21), ALONG THE OFF-RAMP, LEFT INTO UMGENI ROAD (M19), ALONG OR CENTERNARY ROAD TAXI RANK USING ROUTE (1) ABOVE. FROM OHLANGE CASH AND CARRY ON WESTHAM DRIVE, ALONG THE ROAD THE ROAD WHICH GOES PASS OHLANGE HIGH SCHOOL ON THE SOUTH SID OF THE ROUTES DATALED ABOVE. RETURN ROUTE: FROM OHLANGE CASH AND CARRY ON WESTHAM DRIVE, ALONG THE ROAD THE ROAD WHICH GOES PASS OHLANGE HIGH SCHOOL ON THE SOUTH SID OF THE ROUTES DETAILED ABOVE. RETURN ROUTE FROM SOLDIER'S WAY TAXI RANK INTO FIELD STREET, INTO ALBERT STREET FROM SOLDIER'S WAY TAXI RANK INTO FIELD STREET, LEFT INTO LEPODLI DAWSSID AND THE INNER CIRCLE POINTS OR INFORMAL RANKS (MAOTI) ON SCHOOL, LEFT INTO MAIN ROAD 93, ALONG MB3, INTO KWAMASHU HIGHWAY (M25), INTO MR30, AND CONTINUE AS PER THE RETURN ROUTE FROM ANY OF THE INNER CIRCLE POINTS / INFORMAL RANKS (AMAOTI), ON SCHOOL, LEFT INTO MAIN ROAD 93, ALONG MAIN ROAD 93, ALONG MAINS (AMAOTI) ON SCHOOL, LEFT INTO MAIN ROAD 93, ALONG MAIN ROAD 9	Department: Transport Province of KwaZulu-Natal Application Number: APP0165280 2) Applicatin: SP NDLOVU 4) ID NO. 250255084085 4) Sociation: AMAOTI TAXI OWNERS ASSOCIATION 6) Existing Licence Holder: BJ NDLOVU 6) D NO. 6009205668085 6) Construction: DECEASED TRANSFER AND NEW OPERATING 6) Proce of application: DECEASED TRANSFER AND NEW OPERATING 6) Region: GREATER NORTH 10) Region: GREATER NORTH 10) ZOGRT2206LS00053486 - AMAOTI TO DURBAN FROM ANY OF THE INNER CIRCLE POINTS/RANKS (INTERNAL) ON ROAD D403, (MFI GUEEN STREET, RIGHT INTO FIELD STREET AND PROCEED TO SOLDIER'S WAY TO WARWICK AVEWLE, INTO CHETENARY HOAD AND PROCED TO SOLDIER'S WAY TO WARWICK AVEWLE, INTO CHETENARY HOAD AND PROCED TO SOLDIER'S WAY TO ALONG THE RADVER OUTE INTO KWAMASHU HIGHWAY (M25), TURN RIGHT INTO TO ALONG THE RADVER OUTE INTO KWAMASHU HIGHWAY (M25), TURN RIGHT INTO TO CORE NOTARRY FOAD TAME RADVER OVER MAY MAXINA AND PROCED TO SOLDIER'S WAY, RIGHT INTO SOLDIER'S WAY TAXI RANK). ALTERNATIVE ROUTE ALONG THE ABOVE ROUTE INTO KWAMASHU HIGHWAY (M25), TURN RIGHT INTO TO OR CENTENARY FOAD TAXI RANK UNTO FIELD STREET, INTO ALD MENTINO TO OF CHENTARY FOAD TAXI RANK INTO FIELD STREET, INTO ALD MAND MICH GOES PASS OHLANGE HIGH SCHOOL ON THE SOUTH SIDE - LI OG CREATENARY FOAD TAXI RANK INTO FIELD STREET, INTO ALD GROUTH SIDE - LI OF THE ROUTES DETALLED ABOVE. <tr< th=""></tr<>

		transport Department: Transport Province of KwaZulu-Natal	GAZETTE LGKZNG34-2023-NOV REGION: ALL
12.5	2206RT2206LS0	0053490 - AMAOTI TO BESTER'S TAXI RANI	ζ.
	HIGHWAY (M25)		S LANGALIBALELE SCHOOL, LEFT INTO MAIN ROAD 93, ALONG MR93, INTO KWAMASHU AL PARK ROAD AND PROCEED ALONG THE ON-RAMP TO M25, TURN RIGHT INTO BESTER?S
	FROM BESTER' ALONG MR93, T	AXI RANK TO AMAOTI S TAXI RANK (CORNER INDUSTRIAL PARK	ROAD / MR93), INTO INDUSTRIAL PARK ROAD, RIGHT INTO THE ON-RAMP TO MAIN ROAD 93, SSING LANGALIBALELE SCHOOL AND PROCEED TO ANY OF THE INNER CIRCLE POINTS /
		S TAXI RANK, RIGHT INTO INDUSTRIAL PAP	RK ROAD, LEFT INTO FERNHAM DRIVE, LEFT INTO LENHAM DRIVE, LEFT INTO WESTHAM NNER CIRCLE POINTS / INFORMAL RANKS ON ROAD D403 IN AMAOTI.
12.6	2206RT2206U20	0053491 - AMAOTI TO VERULAM	
	SCHOOL, LEFT R102, RIGHT IN	INTO MAIN ROAD 92, ALONG MR93 INTO KI	IAL RANK, MFEKA'S KRAAL, ON ROAD D403, ALONG D403 PASSING LANGALIBALELE VAMASHU HIGHWAY, LEFT INTO THE ON-TAMP TO THE PROVINCIAL ROAD (R102), ALONG STREET, RIGHT INTO IRELAND STREET AND PROCEED TO AN APPROVED TAXI RANK ON
12.7	2206RT2206U80	0053492 - AMAOTI TO UMHLANGA ROCKS	
	DRIVE, LEFT IN THE ON-RAMP 1	TO LENHAM DRIVE, RIGHT INTO NORTHER TO M41, ALONG M41, LEFT INTO THE OFF-F	NKS ON ROAD D403 (MFEKA'S KRAAL), ALONG D403, TURNING LEFT JOINING WESTHAM N DRIVE, LEFT INTO PHOENIX HIGHWAY, ALONG PHOENIX HIGHWAY, TURNING RIGHT INTO IAMP TO UMHLANGA ROCKS DRIVE (M12), LEFT INTO UMHLANGA ROCKS DRIVE, ALONG NAGER WAY AND PROCEED TO AN APPROVED TAXI RANK ON TANAGER WAY.
12.8	KZN601NS11697	7 - AMAOTI TO VERULAM	
	AN UNNAMED R RETURN AFTER ZONDI WAY PIC PASSENGERS, PASS SIPHESIH RETURN ON HIL PASSENGERS, PRIMARY SCHC UP PASSENGEF RANK AND RET	OAD, TURN RIGHT TO D403, AND THEN TU 0,8 KM TURN RIGHT TO D403, LEFT TO MT K UP PASSENGERS, RIGHT TO SIBONGILE RIGHT TO XOLANI MYEZA STREET, PICK UI LE SECONDARY SCHOOL, LEFT TO JABU NG TOP ROAD AND TURN RIGHT TO JABU NG RIGHT TO JABU NGCOBO DRIVE, RIGHT TO JAB IS, ALONG JABU NGCOBO INTO WICK STRI JRN ON THE SAME ROUTE.	MED ROAD, PASS KWAGINGA PRIMARY SCHOOL, PICK UP PASSENGERS AND RETURN ON RN RIGHT TO UNNAMED ROAD, PASS AMAOTI ISLAMI CENTRE, PICK UP PASSENGERS, RIGHT TO UNNAMED ROAD, PASS AMAOTI ISLAMI CENTRE, PICK UP PASSENGERS, RIGHT TO NGCOBO STREET, PICK UP PASSENGERS, LEFT TO RAMBO KHOZA STREET PICK UP PASSENGERS, LEFT TO UKHOZI DRIVE BECOMING 20354 STREET, PICK UP PASSENGERS, IGCOBO PICK UP AND PASSENGERS, RIGHT TO HILTOP ROAD, PICK UP PASSENGERS, CCOBO DRIVE, RIGHT TO SPRING WOOD PICK UP PASSENGERS, INTO NO.4 AREA PICK UP PBUFFELLS DRIVE PICK UP PASSENGER AND LEFT TO RIVERVIEW ROAD, PASS ZENZELENI U NGCOBO. LEFT TO UNNAMED ROAD, PICK UP PASSENGERS, AND RETURN ON D827, PICK EET SET DOWN PASSENGERS, LEFT TO MOSS STREET LEFT TO IRELAND STREET TAXI
	NOTE: IT WAS N	OTED THAT THE ASSOCIATION IS PICK UP	PASSENGERS ALONG THE ENTIRE ROUTE UNTIL THE DESTINATION.

	transport Department: Transport		GAZETTE LGKZNG34-2023-NOV REGION: ALL
	Province of KwaZulu-Natal		
1)	Application Number: APP0165279	2)	Gazette Number: LGKZNG34-2023-NOV
3)	Applicant: SP NDLOVU ID NO. 9205255084085 Association: AMAOTI TAXI OWNERS ASSOCIATION	4)	Applicant Address: 6 LOCH LEMOND PALM LAKES ESTATE TINLEY MANOR 4392
5)	Existing Licence Holder: BJ NDLOVU ID NO. 6009205668085	6)	Existing Licence Holder Address: 6 LOCH LEMOND PALM LAKES ESTATE TINLEY MANOR 4392
7)	Type of application: DECEASED TRANSFER AND NEW OPERATIN LICENCE AND CONVERSION	G 8)	Operating Licence Number: 1355436
9)	Vehicle Type: MINIBUS TAXI	10)	1 X 9-16 (SEATED) + 0 (STANDING)
11)	Region: GREATER NORTH		
12.1	2206RT2206LS00053486 - AMAOTI TO DURBAN FROM ANY OF THE INNER CIRCLE POINTS/RANKS (INTERNAL) ON ROAE LEFT INTO MR93, INTO KWAMASHU HIGHWAY (M25), INTO NORTH COAS QUEEN STREET, RIGHT INTO FIELD STREET AND PROCEED TO SOLDIER WARWICK AVENUE, INTO CENTENARY ROAD AND PROCEED TO CENTE	ST ROAD (R1 R'S WAY TA	02), INTO UMGENI ROAD – (INTO SOLDIER'S WAY, RIGHT INTO XI RANK), OR RIGHT INTO LEOPOLD STREET, RIGHT INTO
	ALTERNATIVE ROUTE ALONG THE ABOVE ROUTE INTO KWAMASHU HIGHWAY (M25), TURN RIG ALONG THE N3, INTO OLD DUTCH ROAD, - (LEFT INTO CENTENARY ROA RIGHT INTO SOLDIER'S WAY, RIGHT INTO SOLDIER'S WAY TAXI RANK).		
	ALTERNATIVE ROUTE ALONG ROUTE (1) ABOVE, INTO KWAMASHU HIGHWAY (M25), TURN RIG OFF-RAMP TO INANDA ROAD (M21), INTO SEA COW LAKE ROAD, RIGHT ROAD (M21), ALONG THE OFF-RAMP, LEFT INTO UMGENI ROAD (M19), A OR CENTENARY ROAD TAXI RANK USING ROUTE (1) ABOVE.	INTO NORTI	H COAST ROAD, OR, TURN LEFT INTO THE OFF-RAMP TO INANDA
	FROM OHLANGE CASH AND CARRY ON WESTHAM DRIVE, ALONG THE F THE ROAD WHICH GOES PASS OHLANGE HIGH SCHOOL ON THE SOUTH OF THE ROUTES DETAILED ABOVE.		
	RETURN ROUTE: DURBAN TO AMAOTI FROM SOLDIER'S WAY TAXI RANK INTO FIELD STREET, INTO ALBERT S' HIGHWAY (M25), ALONG M25, INTO MAIN ROAD 93, ALONG MR93, TURN PROCEED TO ANY OF THE INNER CIRCLE POINTS OR INFORMAL RANKS LANGALIBALELE SCHOOL ON THE FORWARD JOURNEY AND FROM SET	RIGHT INTO S ON ROAD I	D403, ALONG D403 PASSING LANGALIBALELE SCHOOL, AND D403 (MFEKA'S KRAAL). RESTRICTED FROM PICKING UP AT KWA
	ALTERNATIVE ROUTE FROM SOLDIER'S WAY TAXI RANK INTO FIELD STREET, LEFT INTO LEOF N3 WESTERN FREEWAY, ALONG THE N3, LEFT INTO THE ON-RAMP TO T HIGHWAY (MR25), INTO MR93, AND CONTINUE AS PER THE RETURN RO RETURN ROUTE	THE N2, INTO	0 N2, ALONG THE N2, LEFT INTO THE OFF-RAMP TO KWAMASHU
	FROM CENTENARY ROAD TAXI RANK, RIGHT INTO MARKET ROAD LEFT NORTH COAST ROAD, INTO KWAMASHU HIGHWAY (M25), INTO MR93 AN		
12.2	2206RT2206LS00053487 - AMAOTI TO DURBAN CBD FROM ANY OF THE INNER CIRCLE POINTS / INFORMAL RANKS (AMAOTI) SCHOOL, LEFT INTO MAIN ROAD 93, ALONG MR93, INTO KWAMASHU HIG INTO UMGENI ROAD, LEFT INTO ARGYLE ROAD, RIGHT INTO BRICKHILL TURN RIGHT INTO BAY TERRACE, RIGHT INTO STANGER STREET, LEFT STREET, RIGHT INTO FIELD STREET - (AND PROCEED TO SOLDIER'S W AVENUE, INTO CENTENARY ROAD AND PROCEED TO CENTENARY ROA	GHWAY (M2 ROAD, INTO INTO ORDN AY TAXI RAN	5), INTÓ NORTH COAST ROAD (R102), ALONG NORTH COAST ROAD) POINT ROAD, OFF-LOADING PASSENGERS ALONG POINT ROAD, IANCE ROAD, LEFT INTO SOLDIER'S WAY, RIGHT INTO QUEEN IK, OR, LEFT INTO LEOPOLD STREET, RIGHT INTO WARWICK
12.3	2206RT2206LS00053488 - AMAOTI TO MOUNT EDGECOMBE FROM ANY OF THE INNER CIRCLE POINTS / INFORMAL RANKS (AMAOTI) LANGALIBALELE SCHOOL, TURN LEFT INTO MAIN ROAD 93, INTO KWAM N2, TURN LEFT INTO M41 OFF-RAMP, LEFT INTO METROPOLITAN ROUTI	ASHU HIGH	WAY (M25), LEFT INTO THE ON-RAMP TO THE N2, LEFT ALONG THE
12.4	2206RT2206LS00053489 - 1. AMAOTI TO CROSS ROADS (KWAMASHU).		
	FROM AMAOTI (INNER CIRCLE POINTS), ALONG D403 PASS LANGALIBAL HIGHWAY (M25), TURN LEFT INTO THE OFF-RAMP TO MALANDELA ROAD		
	RETURN ROUTE 4		
	4.2. KWAMASHU CROSS ROADS TO AMAOTI		
	FROM KWAMASHU CROSS ROADS TAXI RANK (CORNER OF MALANDEL/ KWAMASHU HIGHWAY (M25), INTO MAIN ROAD 93, ALONG MAIN ROAD 9 AND PROCEED TO ANY OF THE INNER CIRCLE POINTS / INFORMAL RAN	3, TURN RIG	HT INTO D403, ALONG D403, PASSING LANGALIBALELE SCHOOL

		transport Department: Transport Province of KwaZulu-Natal	GAZETTE LGKZNG34-2023-NOV REGION: ALL
12.5	2206RT2206LS0	0053490 - AMAOTI TO BESTER'S TAXI RANK.	
	HIGHWAY (M25)		ALIBALELE SCHOOL, LEFT INTO MAIN ROAD 93, ALONG MR93, INTO KWAMASHU ROAD AND PROCEED ALONG THE ON-RAMP TO M25, TURN RIGHT INTO BESTER?S
	FROM BESTER' ALONG MR93, T	TAXI RANK TO AMAOTI S TAXI RANK (CORNER INDUSTRIAL PARK ROAD /	VR93), INTO INDUSTRIAL PARK ROAD, RIGHT INTO THE ON-RAMP TO MAIN ROAD 93, LANGALIBALELE SCHOOL AND PROCEED TO ANY OF THE INNER CIRCLE POINTS /
	5.3. ALTERNATI FROM BESTER' DRIVE, RIGHT II	S TAXI RANK, RIGHT INTO INDUSTRIAL PARK ROAI	D, LEFT INTO FERNHAM DRIVE, LEFT INTO LENHAM DRIVE, LEFT INTO WESTHAM IRCLE POINTS / INFORMAL RANKS ON ROAD D403 IN AMAOTI.
12.6	2206RT2206U20	0053491 - AMAOTI TO VERULAM	
	SCHOOL, LEFT R102, RIGHT IN	ÌNTO MAIN ROAD 92, ALONG MR93 INTO KWAMASH	IK, MFEKA'S KRAAL, ON ROAD D403, ALONG D403 PASSING LANGALIBALELE 1U HIGHWAY, LEFT INTO THE ON-TAMP TO THE PROVINCIAL ROAD (R102), ALONG T, RIGHT INTO IRELAND STREET AND PROCEED TO AN APPROVED TAXI RANK ON
12.7	2206RT2206U80	0053492 - AMAOTI TO UMHLANGA ROCKS	
	DRIVE, LEFT IN THE ON-RAMP	TO LENHAM DRIVE, RIGHT INTO NORTHERN DRIVE TO M41, ALONG M41, LEFT INTO THE OFF-RAMP TO	ROAD D403 (MFEKA'S KRAAL), ALONG D403, TURNING LEFT JOINING WESTHAM , LEFT INTO PHOENIX HIGHWAY, ALONG PHOENIX HIGHWAY, TURNING RIGHT INTO) UMHLANGA ROCKS DRIVE (M12), LEFT INTO UMHLANGA ROCKS DRIVE, ALONG WAY AND PROCEED TO AN APPROVED TAXI RANK ON TANAGER WAY.
12.8	KZN601NS1169	77 - AMAOTI TO VERULAM	
	AN UNNAMED F RETURN AFTEF ZONDI WAY PIC PASSENGERS, PASS SIPHESIH RETURN ON HII PASSENGERS, PRIMARY SCHC UP PASSENGEF RANK AND RET	IOAD, TURN RIGHT TO D403, AND THEN TURN RIG N 0,8 KM TURN RIGHT TO D403, LEFT TO MTIYEDW/ K UP PASSENGERS, RIGHT TO SIBONGILE NGCOB RIGHT TO XOLANI MYEZA STREET, PICK UP PASS ILE SECONDARY SCHOOL, LEFT TO JABU NGCOBC TOP ROAD AND TURN RIGHT TO JABU NGCCOBC RIGHT TO JABU NGCOBO DRIVE, RIGHT TO JABU NGCCO OL, PICK UP PASSENGERS, RIGHT TO JABU NGCC RS, ALONG JABU NGCOBO INTO WICK STREET SET URN ON THE SAME ROUTE.	DAD, PASS KWAGINGA PRIMARY SCHOOL, PICK UP PASSENGERS AND RETURN ON IT TO UNNAMED ROAD, PASS AMAOTI ISLAMI CENTRE, PICK UP PASSENGERS, ISITHOLE, RIGHT TO FANA KHUMALO STREET, PICK UP PASSENGERS, RIGHT TO O STREET, PICK UP PASSENGERS, LEFT TO RAMBO KHOZA STREET PICK UP ENGERS, LEFT TO UKHOZI DRIVE BECOMING 20354 STREET, PICK UP PASSENGERS, PICK UP AND PASSENGERS, RIGHT TO HILTOP ROAD, PICK UP PASSENGERS, PICK UP AND PASSENGERS, RIGHT TO HILTOP ROAD, PICK UP PASSENGERS, DRIVE, RIGHT TO SPRING WOOD PICK UP PASSENGERS, INTO NO.4 AREA PICK UP LLS DRIVE PICK UP PASSENGER AND LEFT TO RIVERVIEW ROAD, PASS ZENZELENI IBO. LEFT TO UNNAMED ROAD, PICK UP PASSENGERS, AND RETURN ON D827, PICK DOWN PASSENGERS, LEFT TO MOSS STREET LEFT TO IRELAND STREET TAXI
	NOTE: IT WAS N	NOTED THAT THE ASSOCIATION IS PICK UP PASSE	NGERS ALONG THE ENTIRE ROUTE UNTIL THE DESTINATION.

		transport		C A ZETTE
25		transport Department:		GAZETTE
2		Transport		LGKZNG34-2023-NOV
	ALLER SALE	Province of KwaZulu-Natal		REGION: ALL
1)	Application Nur	nber: APP0165266	2)	Gazette Number: LGKZNG34-2023-NOV
3)	Applicant: MO H ID NO. 6505135		4)	Applicant Address: PO BOX 157
		IUTHUKANI TAXI ASSOCIATION (HARDING)		HARDING
				4000
5)		e Holder: NOT APPLICABLE	6)	4680 Existing Licence Holder Address:
ļ ,	ID NO. NOT APP	PLICABLE	,	NOT APPLICABLE
7)	Type of applicat	tion: NEW OPERATING LICENCE	8)	Operating Licence Number: LGKZN1003000345
9)	Vehicle Type: N		10)	1 X 15 (SEATED) + 0 (STANDING)
11)	Region: UGU-O	GWINI		
12.1	22026D21004R1	0052004 - HARDING TAXI RANK TO DURBAN.		
	UNTIL APPROAC AND TURN TO T ROAD, TURN RI (OFFLOAD & LO YOU JOIN SMITI FORWARD ROU	CHING LIVINGSTONE / HAWKINS STREET INTERSECT HE RIGHT (EAST) PROCEED AND TURN LEFT INTO JC GHT TO OLD MAIN ROAD (TE HUIS), TURN RIGHT TO I AD), (SWINTON ROAD), PROCEED TO N2 UNTIL YOU H STREET, WARWICK AVENUE, OLD DUTCH ROAD, CE TE IN REVERSE.	ION, TURN RIGH DYNER ROAD, T MOBENI ROAD (JOIN SMITH ST	G THE INTERSECTION, TURN LEFT INTO LIVINGSTONE STREET HT INTO HAWKINS STREET LEADING TO N2. PROCEED ALONG N2 URN LEFT INTO PROSPECTON ROAD, TURN RIGHT TO WILCOX JOIN HIMALAYAS ROAD (PENDLEBURY ROAD), TO RANK 59A REET, WARWICK AVENUE, OLD DUTCH ROAD, CENTENARY UNTIL IL YOU REACH RANK B. OFFLOAD, LOAD AND RETURN ALONG THE
12.2		0052007 - HARDING TAXI RANK TO IZINGOLWENI.		
	STREET UNTIL	YOU APPROACH THE LIVINGSTONE / HAWKINS STRE	ET INTERSECTI TIL YOU TURN	EACHING THE INTERSECTION YOU TURN LEFT INTO LIVINGSTONE ON; TURN RIGHT INTO HAWKINS STREET LEADING TO N2. TO THE RIGHT INTO APPROVED TAXI RANK IN IZINGOLWENI.
12.3	22026D22068T1	0052008 - HARDING TAXI RANK TO PIETERMARITZBU	RG.	
	APPROACHING LEFT (WEST) PF PIETERMARITZE	THE LIVINGSTONE / HAWKINS STREET INTERSECTIO ROCEED UNTIL TURNING RIGHT TO R56. PROCEED AI	N AND TURN R LONG R56 AND TURN LEFT INTC	COMMERCIAL ROAD UNTIL JOINING LONGMARKET STREET INTO
		F AT MZIMKHULU, IXOPO AND RICHMOND.		
12.4		0052009 - HARDING TAXI RANK TO KOKSTAD.		
	STREET UNTIL	YOU APPROACH THE LIVINGSTONE / HAWKINS STRE	ET INTERSECTI	EACHING THE INTERSECTION, TURN LEFT INTO LIVINGSTONE ON TURN RIGHT INTO HAWKINS STREET LEADING TO N2. DVED TAXI RANK IN KOKSTAD TAXI RANK OFFLOAD, LOAD AND
12.5	22026D22026D0	0052010 - HARDING TAXI RANK TO EGUGWINI.		
	STREET UNTIL A PROCEED ALON TAXI RANK IN G	APPROACHING THE LIVINGSTONE / HAWKINS STREE NG N2 AND TURN TO THE RIGHT, PROCEED UNTIL YO UGWINI. OFFLOAD, LOAD AND RETURN ALONG THE F	T INTERSECTIO	CHING THE INTERSECTION, TURN LEFT INTO LIVINGSTONE N; TURN RIGHT INTO HAWKINS STREET LEADING TO N2. E LEFT TO UMZIMKULU ROAD AND PROCEED INTO APPROVED TE IN REVERSE.
12.6	22026D22026D0	0052014 - HARDING TAXI RANK TO KWA MBOTHO.		
	STREET UNTIL /	APPROACHING THE LIVINGSTONE / HAWKINS STREE TURN RIGHT (EAST), PROCEED INTO APPROVED TA)	T INTERSECTIO	CHING THE INTERSECTION TURN LEFT INTO LIVINGSTONE N, TURN RIGHT INTO HAWKINS STREET LEADING TO N2. PROCEED IMBOTHO. OFFLOAD, LOAD AND RETURN ALONG THE FORWARD
12.7	22026D22026D0	0052016 - HARDING TAXI RANK TO NYUSWA.		
	STREET UNTIL	YOU APPROACH THE LIVINGSTONE / HAWKINS STRE	ET INTERSECTI	CHING THE INTERSECTION, YOU TURN LEFT INTO LIVINGSTONE ON; TURN RIGHT INTO HAWKINS STREET LEADING TO N2. INK IN NYUSWA. OFFLOAD, LOAD AND RETURN ALONG THE
12.8	22026D22067A1	0052006 - HARDING TO PORT SHEPSTONE		
	UNTIL APPROAD ALONG N2, TUR FORWARD ROU	CHING THE LIVINGSTONE / HAWKINS STREET INTERS N TO THE RIGHT (EAST) AND PROCEED TO APPROVE TE IN REVERSE.	SECTION, AND T	IG THE INTERSECTION, TURN LEFT INTO LIVINGSTONE STREET TURN RIGHT INTO HAWKINS STREET LEADING TO N2. PROCEED N PORT SHEPSTONE. OFFLOAD, LOAD AND RETURN ALONG THE
12.9	FROM APPROVI STREET UNTIL	APPROACHING THE LIVINGSTONE / HAWKINS STREE	T INTERSECTIO	CHING THE INTERSECTION, YOU TURN LEFT INTO LIVINGSTONE IN; TURN RIGHT INTO HAWKINS STREET LEADING TO N2. PROCEED WEZI (WEZA ROAD). OFFLOAD, LOAD AND RETURN ALONG THE
12.10	22026D22026D0	0052015 - HARDING TO SANTOMBE		
	STREET UNTIL	APPROACHING LIVINGSTONE / HAWKINS STREET INT TURN RIGHT (EAST), PROCEED INTO APPROVED TA)	ERSECTION, TU	CHING THE INTERSECTION, TURN LEFT INTO LIVINGSTONE JRN RIGHT INTO HAWKINS STREET LEADING TO N2. PROCEED TOMBE. OFFLOAD, LOAD AND RETURN ALONG THE FORWARD



CONTINUES ON PAGE 130 OF BOOK 2

Printed by and obtainable from the Government Printer, Bosman Street, Private Bag X85, Pretoria, 0001. Contact Centre Tel: 012-748 6200. eMail: info.egazette@gpw.gov.za Publications: Tel: (012) 748 6053, 748 6061, 748 6065

This gazette is also available free online at www.gpwonline.co.za



KwaZulu-Natal Province KwaZulu-Natal Provinsie

Isifundazwe saKwaZulu-Natali

Provincial Gazette • Provinsiale Koerant • Igazethi Yesifundazwe

(Registered at the post office as a newspaper) • (As 'n nuusblad by die poskantoor geregistreer) (Irejistiwee njengephephandaba eposihhovisi)

Vol: 17

PIETERMARITZBURG 28 DECEMBER 2023 28 DESEMBER 2023

No: 2639

Part 2 of 2 We all have the power to prevent AIDS AIDS affrects us call us call Prevention is the cure Part 2 of 2 AIDS AIDS HELPUNE D800 012 322 DEPARTMENT OF HEALTH

N.B. The Government Printing Works will not be held responsible for the quality of "Hard Copies" or "Electronic Files" submitted for publication purposes



		transport Department: Transport Province of KwaZulu-Natal		GAZETTE LGKZNG34-2023-NOV REGION: ALL
1)	Application Nun	nber: APP0165675	2)	Gazette Number: LGKZNG34-2023-NOV
3)	Applicant: BM Z ID NO. 61050252 Association: KW		4)	Applicant Address: P.O.BOX 27400 CUMBERWOOD KWA-ZULU NATAL 3235
5)	Existing Licence ID NO. NOT APP	e Holder: NOT APPLICABLE LICABLE	6)	Existing Licence Holder Address: NOT APPLICABLE
7)	Type of applicat	ion: NEW OPERATING LICENCE	8)	Operating Licence Number: LGKZN0403000418
9)	Vehicle Type: M	INIBUS	10)	1 X 15 (SEATED) + 0 (STANDING)
11)	Region: UMGUN	IGUNDLOVU		
12.1	1.FROM APPROV RETURN TO MAG EASTWOOD DRG TURN RIGHT ON RIGHT TO ECHC STREET ON THE COMMERCIAL S	QONGQO STORE, PICK AND DROP GO STRAIGHT TO WAR DP. I MANNING AVE ROAD GO STRAIGHT PICK AND DROP TUF 9 ROAD PICK AND DROP JOIN EAST STREET ON THE CIRC 5 CROSS BOSHOP STREET TO MARKET SQUARE TURN RIG	TBURG C RN LEFT T LE STRAIG GHT TO O TURN BY E	GQO STORE TURN RIGHT VIA NONZILA AND MPISEMHLOPHE TO ROSS, TURN LEFT PICK AND DROP TILL L. C. M. FACTORY, O ORTMAN ROAD (M20) PICK AND DROP, CROSS FREE WAY, TURN 3HT, TURN LEFT TO LOOP STREET, TURN RIGHT TO RETIEF TTO STREET AND TURN LEFT TO PIETERMARITZ STREET CROSS ISERG STREET PICK AND DROP CROSS CHAPEL, COMMERCIAL, IT TO RANK NO.5 AND RETURN.

	transport Department: Transport Province of KwaZu	ulu-Natal		GAZETTE LGKZNG34-2023-NOV REGION: ALL
1)	Application Number: APP0165231	2)		Gazette Number: LGKZNG34-2023-NOV
3)	Applicant: NN MAJOLA ID NO. 6009150385081 Association: MAHLABATHINI-ULUNDI TI	4) RANS. ASSOCIATION		Applicant Address: PO BOX 184 ULUNDI 3838
5)	Existing Licence Holder: NA MAJOLA ID NO. 5508155816082	6)		Existing Licence Holder Address: PO BOX 184 ULUNDI 3838
7)	Type of application: DECEASED TRANS	SFER 8)		Operating Licence Number: LGKZN0803001108
9)	Vehicle Type: MINIBUS	10)	1 X 15 (SEATED) + 0 (STANDING)
11)	Region: ZULULAND			
12.1	2206YH21004R10051909 - ULUNDI TO DURE	BAN		
	STRAIGHT INTO N3. PROCEED ALONG N3 U TURN RIGHT INTO OSBORNE TAXI RANK (E	UNTIL DURBAN, TURN LEFT INTO ALIC DURBAN STATION) OFF-LOAD AND LOA RN LEFT INTO UMHLANGA RIDGE INTO	ES AD, I N2	OCEED LEFT ALONG R66 UNTIL JOINING DOKODWENI RAM PLAZA TREET AND OFF-LOAD, TURN RIGHT UMNGENI ROAD (R102) AND PROCEED WITH STAMFORT HILL ROAD AND TURN RIGHT INTO NORTH OR PROCEED WITH M4 NORTH AND JOIN N2 NORTH AT E.
12.2	2206YH2207XJ10051905 - ULUNDI TO EMPA	ANGENI		
	FROM ULUNDI PLAZA TAXI RANK JOIN PRIM BIYELA STREET TO OK TAXI RANK, OFFLO. PLAZA TAXI RANK USING THE SAME ROUT	ADING AND LOADING, REJOIN R34 TO	D TC MA	D KIND DINIZULU HIGHWAY (R66) AND JOIN R34 AND TURN INTO XWELL OLD TAXI RANK LOAD AND OFF-LOAD. RETURN TO ULUNDI
12.3	2206YH2206Y410051906 - ULUNDI TO MELM	ЛОТН		
) KIND DINIZULU HIGHWAY (R66) AND JOIN R34, TURN LEFT TO N TO ULUNDI PLAZA TAXI RANK USING THE SAME ROUTE.
12.4	2206YH2207J510051907 - ULUNDI TO VRYH	IEID		
	PROCEED ALONG THE ROAD INTO VRYHE	ID AND JOIN CHURCH STREET INTO VI	RY⊦) KIND DINIZULU HIGHWAY (R66). TURN LEFT INTO R34 AND IEID PLAZA TAXI RANK, OFF-LOAD AND LOAD. PROCEED TO JRN TO ULUNDI PLAZA TAXI RANK USING THE SAME ROUTE.
12.5	2206YH22076I10051908 - ULUNDI TO NONG	OMA		
	FROM ULUNDI PLAZA TAXI RANK JOIN PRI TO NONGOMA, OFF-LOAD AND LOAD. RET			O KIND DINIZULU HIGHWAY, TURN RIGHT INTO R66 AND PROCEED THE SAME ROUTE.
12.6	2206YH2209QU10051910 - ULUNDI TO MAN	DINI		
				IOCEED UNTIL JOINING R102 AND TURN RIGHT PASSING A TAXI RANK. RETURN TO ULUNDI PLAZA TAXI RANK USING THE
12.7	2206YH11008Z10051912 - ULUNDI TO JOHA	NNESBURG		
	PASSING VOLKRUST AND JOIN N3 NORTH	AND TURN LEFT INTO VOSLOORUS TA	AXI I ERS	UTH, PROCEED AND JOIN R34 NORTH, JOIN N11 NORTH TO R23 RANK, OFFLOAD AND REJOIN N3 NORTH. JOIN M1 NORTH INTO M2 : STREET AND TURN LEFT INTO WANDERERS STREET, PARK CITY IE SAME ROUTE.
12.8	2206YH2207EP10051913 - ULUNDI TO NKAN	NDLA		
	FROM ULUNDI PLAZA TAXI RANK JOIN PRI PROCEED TO NKANDLA TAXI RANK, OFF-L	NCESS MAGOGO ROAD AND JOIN R66 OAD AND LOAD. RETURN TO ULUNDI	SO PLA	UTH AND JOIN R68 NORTH. TURN LEFT INTO NKANDLA ROAD AND ZA TAXI RANK USING THE SAME ROUTE.
12.9	2206YH2206YH00051915 - ULUNDI TO NQU	THU VIA BABANANGO		
				UTH AND JOIN R68 TO BABANANGO, OFF-LOAD AT BABANANGO RETURN BACK TO ULUNDI PLAZA TAXI RANK USING THE SAME

5	transport		GAZETTE
	Transport		LGKZNG34-2023-NOV REGION: ALL
	Province of KwaZulu-Natal		REGION: ALL
1)	Application Number: APP0165195	2)	Gazette Number: LGKZNG34-2023-NOV
3)	Applicant: TC MSELEKU ID NO. 6810260834086 Association: AMAOTI TAXI OWNERS ASSOCIATION	4)	Applicant Address: 14071 LUSAKA AREA AMAOTI INANDA
5)	Existing Licence Holder: NOT APPLICABLE ID NO. NOT APPLICABLE	6)	4310 Existing Licence Holder Address: NOT APPLICABLE
7)	Type of application: NEW OPERATING LICENCE	8)	Operating Licence Number: LKNKZN0143708
9)	Vehicle Type: MINIBUS	10)	1 X 15 (SEATED) + 0 (STANDING)
11)	Region: GREATER NORTH		
12.1	2206RT2206LS00053486 - AMAOTI TO DURBAN FROM ANY OF THE INNER CIRCLE POINTS/RANKS (INTERNAL) ON ROAD D LEFT INTO MR93, INTO KWAMASHU HIGHWAY (M25), INTO NORTH COAST QUEEN STREET, RIGHT INTO FIELD STREET AND PROCEED TO SOLDIER'S WARWICK AVENUE, INTO CENTENARY ROAD AND PROCEED TO CENTENA	ROAD (R1 S WAY TA	02), INTO UMGENI ROAD – (INTO SOLDIER'S WAY, RIGHT INTO XI RANK), OR RIGHT INTO LEOPOLD STREET, RIGHT INTO
	ALTERNATIVE ROUTE ALONG THE ABOVE ROUTE INTO KWAMASHU HIGHWAY (M25), TURN RIGH ALONG THE N3, INTO OLD DUTCH ROAD, - (LEFT INTO CENTENARY ROAD RIGHT INTO SOLDIER'S WAY, RIGHT INTO SOLDIER'S WAY TAXI RANK).		
	ALTERNATIVE ROUTE ALONG ROUTE (1) ABOVE, INTO KWAMASHU HIGHWAY (M25), TURN RIGHT OFF-RAMP TO INANDA ROAD (M21), INTO SEA COW LAKE ROAD, RIGHT IN ROAD (M21), ALONG THE OFF-RAMP, LEFT INTO UMGENI ROAD (M19), ALC OR CENTENARY ROAD TAXI RANK USING ROUTE (1) ABOVE.	TO NORT	H COAST ROAD, OR, TURN LEFT INTO THE OFF-RAMP TO INANDA
	FROM OHLANGE CASH AND CARRY ON WESTHAM DRIVE, ALONG THE RO THE ROAD WHICH GOES PASS OHLANGE HIGH SCHOOL ON THE SOUTH S OF THE ROUTES DETAILED ABOVE.		
	RETURN ROUTE: DURBAN TO AMAOTI FROM SOLDIER'S WAY TAXI RANK INTO FIELD STREET, INTO ALBERT STR HIGHWAY (M25), ALONG M25, INTO MAIN ROAD 93, ALONG MR93, TURN RIU PROCEED TO ANY OF THE INNER CIRCLE POINTS OR INFORMAL RANKS C LANGALIBALELE SCHOOL ON THE FORWARD JOURNEY AND FROM SETTI	GHT INTO	D403, ALONG D403 PASSING LANGALIBALELE SCHOOL, AND D403 (MFEKA'S KRAAL). RESTRICTED FROM PICKING UP AT KWA
	ALTERNATIVE ROUTE FROM SOLDIER'S WAY TAXI RANK INTO FIELD STREET, LEFT INTO LEOPO N3 WESTERN FREEWAY, ALONG THE N3, LEFT INTO THE ON-RAMP TO TH HIGHWAY (MR25), INTO MR93, AND CONTINUE AS PER THE RETURN ROUT RETURN ROUTE	E N2, INTO	O N2, ALONG THE N2, LEFT INTO THE OFF-RAMP TO KWAMASHU
	FROM CENTENARY ROAD TAXI RANK, RIGHT INTO MARKET ROAD LEFT IN NORTH COAST ROAD, INTO KWAMASHU HIGHWAY (M25), INTO MR93 AND		
12.2	2206RT2206LS00053487 - AMAOTI TO DURBAN CBD FROM ANY OF THE INNER CIRCLE POINTS / INFORMAL RANKS (AMAOTI), C SCHOOL, LEFT INTO MAIN ROAD 93, ALONG MR93, INTO KWAMASHU HIGH INTO UMGENI ROAD, LEFT INTO ARGYLE ROAD, RIGHT INTO BRICKHILL RO TURN RIGHT INTO BAY TERRACE, RIGHT INTO STANGER STREET, LEFT IN STREET, RIGHT INTO FIELD STREET - (AND PROCEED TO SOLDIER'S WAY AVENUE, INTO CENTENARY ROAD AND PROCEED TO CENTENARY ROAD	IWAY (M2 OAD, INTO ITO ORDN ' TAXI RAN	5), INTO NORTH COAST ROAD (R102), ALONG NORTH COAST ROAD) POINT ROAD, OFF-LOADING PASSENGERS ALONG POINT ROAD, IANCE ROAD, LEFT INTO SOLDIER'S WAY, RIGHT INTO QUEEN IK, OR, LEFT INTO LEOPOLD STREET, RIGHT INTO WARWICK
12.3	2206RT2206LS00053488 - AMAOTI TO MOUNT EDGECOMBE FROM ANY OF THE INNER CIRCLE POINTS / INFORMAL RANKS (AMAOTI) O LANGALIBALELE SCHOOL, TURN LEFT INTO MAIN ROAD 93, INTO KWAMAS N2, TURN LEFT INTO M41 OFF-RAMP, LEFT INTO METROPOLITAN ROUTE (SHU HIGH	WAY (M25), LEFT INTO THE ON-RAMP TO THE N2, LEFT ALONG THE
12.4	2206RT2206LS00053489 - 1. AMAOTI TO CROSS ROADS (KWAMASHU).		
	FROM AMAOTI (INNER CIRCLE POINTS), ALONG D403 PASS LANGALIBALEI HIGHWAY (M25), TURN LEFT INTO THE OFF-RAMP TO MALANDELA ROAD /		
	RETURN ROUTE 4		
	4.2. KWAMASHU CROSS ROADS TO AMAOTI		
	FROM KWAMASHU CROSS ROADS TAXI RANK (CORNER OF MALANDELA F KWAMASHU HIGHWAY (M25), INTO MAIN ROAD 93, ALONG MAIN ROAD 93, AND PROCEED TO ANY OF THE INNER CIRCLE POINTS / INFORMAL RANKS	TURN RIC	GHT INTO D403, ALONG D403, PASSING LANGALIBALELE SCHOOL

		transport Department: Transport Province of KwaZulu-Nata	al	GAZETTE LGKZNG34-2023-NOV REGION: ALL
12.5	2206RT2206LS00	0053490 - AMAOTI TO BESTER'S TAXI	RANK.	
	HIGHWAY (M25)		, PASS LANGALIBALELE SCHOOL, LEFT INTO MAIN STRIAL PARK ROAD AND PROCEED ALONG THE OI	
	RETURN ROUTE 5.2. BESTER'S TAXI RANK TO AMAOTI FROM BESTER'S TAXI RANK (CORNER INDUSTRIAL PARK ROAD / MR93), INTO INDUSTRIAL PARK ROAD, RIGHT INTO THE ON-RAMP TO MAIN RO. ALONG MR93, TURNING RIGHT INTO D403, ALONG D403 PASSING LANGALIBALELE SCHOOL AND PROCEED TO ANY OF THE INNER CIRCLE POIN INFORMAL RANKS ON ROAD D403 IN AMAOTI.			
		S TAXI RANK, RIGHT INTO INDUSTRIA	L PARK ROAD, LEFT INTO FERNHAM DRIVE, LEFT I THE INNER CIRCLE POINTS / INFORMAL RANKS ON	
12.6	2206RT2206U200	0053491 - AMAOTI TO VERULAM		
	SCHOOL, LEFT I	NTO MAIN ROAD 92, ALONG MR93 IN O WICKS STREET, TURN LEFT INTO	FORMAL RANK, MFEKA'S KRAAL, ON ROAD D403, / TO KWAMASHU HIGHWAY, LEFT INTO THE ON-TAM TODD STREET, RIGHT INTO IRELAND STREET AND	IP TO THE PROVINCIAL ROAD (R102), ALONG
12.7	2206RT2206U800	0053492 - AMAOTI TO UMHLANGA RO	CKS	
	DRIVE, LEFT INT THE ON-RAMP T	O LENHAM DRIVE, RIGHT INTO NOR O M41, ALONG M41, LEFT INTO THE	AL RANKS ON ROAD D403 (MFEKA'S KRAAL), ALON IHERN DRIVE, LEFT INTO PHOENIX HIGHWAY, ALO DFF-RAMP TO UMHLANGA ROCKS DRIVE (M12), LE TO TANAGER WAY AND PROCEED TO AN APPROV	NG PHOENIX HIGHWAY, TURNING RIGHT INTO FT INTO UMHLANGA ROCKS DRIVE, ALONG

		transport Department: Transport		GAZETTE LGKZNG34-2023-NOV
	STATISTICS.	Province of KwaZulu-Natal		REGION: ALL
1) 3)	Applicant: XOLA ID NO. 86083154		2) 4)	Gazette Number: LGKZNG34-2023-NOV Applicant Address: P.O BOX 1264 DUNDEE KWAZULU-NATAL 3000
5)	Existing Licence ID NO. NOT APP	Beneficial Holder: Not Applicable	6)	Existing Licence Holder Address: NOT APPLICABLE
7) 9) 11)	Type of applicat Vehicle Type: M Region: UMZIN		8) 10)	Operating Licence Number: LGKZN0203000532 1 X 15 (SEATED) + 0 (STANDING)
12.1	21004P2100BF10	0047597 - DUNDEE TO NQUTU		
	PROCEED ALON ACROSS P54 IN REVERSE. CONDITIONS / R THE PICKING UP BETWEEN DUNI	IG VICTORIA STREET (R68), FOLLOW R68/R33, TUR TO P36/2, PROCEED ALONG P36/2 TURN LEFT INTO ESTRICTIONS 2 AND SETTING DOWN OF PASSENGERS ON THIS F DEE TAXI ASSOCIATION AND NQUTHU TAXI ASSOC 2 ONLY BE ALLOCATED TO THOSE MEMBERS AND	IN RIGHT INTO R6 NQUTU TAXI RAI ROUTE MUST BE (IATION DATED 20	ITH STREET, TURN RIGHT INTO VICTORIA STREET (R68), 8 FOLLOW R68 TO NQUTHU, TURN RIGHT AT NQUTHU (R68/P54), VK, OFFLOAD, LOAD AND ALONG THE FORWARD ROUTE IN CONDUCTED STRICTLY AND IN ACCORDANCE WITH AGREEMENT 06. 01. 03. IICH SPECIFICALLY APPLICATION HAVE BEEN MADE AND
12.2		0047599 - DUNDEE TO ANNIEVILLE		
	PROCEED ALON TURN RIGHT IN PROCEED ALON CONDITIONS: NU ALTERNATIVE 2 FROM DUNDEE PROCEED ALON	IG VICTORIA STREET (R68), TURN RIGHT INTO KAR 'O R621 PROCEED ALONG R621 TO HATTINGSPRU IG P38 TO ANNIEVILLE, KWAMDAKANE TAXI RANK, D PICK UP ALLOWED AT ANNIVILLE AS PER THE IN TAXI RANK TURN RIGHT INTO SMITH STREET, PRC IG VICTORIA STREET (R68), TURN LEFT INTO BROV	RL LANDMAN STRE IT, FOLLOW R621 OFFLOAD, LOAD STRUCTION OF D DCEED ALONG SM WNING STREET, P	ITH STREET, TURN RIGHT INTO VICTORIA STREET (R68), EET, PROCED ALONG KARL LANDMAN STREET, FOLLOW R68 TO DANNHAUSER, FOLLOW R621, TURN RIGHT INTO P38, AND RETURN ALONG THE FORWARD ROUTE IN REVERSE. UNDEE TAXI ASSOCIATION. ITH STREET, TURN RIGHT INTO VICTORIA STREET (R68), ROCEED ALONG BROWNING STREET, TURN RIGHT INTO UNION CEED ALONG BROWNING STREET, TURN RIGHT INTO UNION CEED ALONG ARGYLL STREET TO P272 FOLLOW P272 TO
12.3	ANNIEVILLE, KW	AMDAKANE TAXI RANK, OFFLOAD, LOAD AND RET 0047600 - DUNDEE TO GERMISTON		
12.5	ALTERNATIVE 1 (R68), PROCEEE FOLLOW R68, TI INTO N11, FOLLI FOLLOW R34 TC INTO N3, FOLLO (R21/MET43), PF WITH N3, TO N1 RETURN ALONG	FROM DUNDEE TAXI RANK TURN RIGHT INTO SMI ALONG VICTORIA STREET (R68), TURN RIGHT INT JRN RIGHT INTO R621, FOLLOW TO N11 TO HATTIN DW N11 TO NEWCASTLE, PROCEED THOUGH NEW VREDE, FOLLOW R34 TO CORNELIA (R103), FOLL W N3 TO HEIDELBERG, PROCEED AND ALONG N3 OCEED TO BOKSBURG/VOSLOORUS TAXI RANK P 7 OFF RAMP INTO OLIVIER ROAD (M53), PROCEED THE FORWARD ROUTE IN REVERSE.	O KARL LANDMAI IGSPRUIT, FOLLO CASTLE TURN LE JOW R103, FOLLO TO VOSLOORUS, ROCEED ALONG WITH M53 TO GEI	CEED ALONG SMITH STREET, TURN RIGHT INTO VICTORIA STREET N STREET, PROCEED ALONG KARL LANDMAN STREET (R68), W R621 TO DANNHAUSER, FOLLOW R621 TO N11, TURN RIGHT FT INTO R34 TOWARD (MEMEL), PROCEED ALONG R34 TO MEMEL, W R103 TO VILLIERS, PROCEED ALONG R103 AND TURN RIGHT PROCEED WITH N3 OFF RAMP INTO BARRY MARAIS ROAD BARRY MARAIS ROAD (R21/MET 43) ON RAMP, INTO N3, PROCEED RMISTON RAILWAY STATION TAXI RANK, OFFLOAD, LOAD AND
	TO VOLKSRUS STREET, TURN I STANDERTON (I TURN LEFT INTO PAST BALFOUR PROCEED WITH BARRY MARAIS EAST), PROCEE	INTO LAINGSNEK STREET, PROCEED ALONG LAIN RIGHT INTO DAN PIENAAR STREET (R543), PROCE 30THA STREET), PROCEED ALONG BOTHA STREET NROG STREET, PROCEED ALONG KROG STREET FOLLOW R23 TO HEIDELBERG, AT HEIDELBERG T N3 OFF RAMP INTO BARRY MARAIS ROAD (R21/MET 43), ONRAMP INTO N3, PROCEED	GSNEK STREET, 1 ED ALONG DAN F T, TURN LEFT INT , EXIT STANDERT URN RIGHT INTO ET43), PROCEED WITH N3 TO N17 I	TO NEWCASTLE. BYPASS NEWCASTLE AND PROCEED ALONG N11 'URN LEFT INTO JOUBERT STREET, PROCEED ALONG JOUBERT IENAAR STREET, TURN RIGHT INTO R23, FOLLOW R23 TO O LOMBAARD STREET, PROCEED ALONG LOMBAARD STREET, ON ON R23, FOLLOW R23 PAST GREYLINGSTAD, FOLLOW R23 N3 TOWARDS JOHANNESBURG, FOLLOW N3 TO VOSLOORUS, TO BOKSBURG/VOKSLOORUS TAXI RANK, PROCEED ALONG NTERCHANGE, PROCEED WITH N3 RIGHT TO GERMISTON (N17 M53 TO GERMISTON RAILWAY STATION TAXI RANK, OFFLOAD,
12.4	21004P21003Q1	0047348 - DUNDEE TO POMEROY (VIA HELPMEKAA	R)	
	PROCEED ALON R33 TO POMERO	IG VICTORIA STREET, LEFT INTO WILSON STREET	(R33), PROCEED	ITH STREET, TURN RIGHT INTO VICTORIA STREET (R68), ALONG WILSON STREET, FOLLOW R33 TO HELPMEKAAR, FOLLOW E STREET, TURN LEFT INTO POMEROY TAXI RANK AND RETURN
12.5	21004P2100F510	047349 - DUNDEE TO DANNHAUSER		
	PROCEED ALON R621, PROCEED	G VICTORIA STREET (R68), TURN INTO KARL LAND	DMAN, PROCEED A	ITH STREET, TURN RIGHT INTO VICTORIA STREET (R68), ALONG KARL LANDMAN STREET, FOLLOW R68 TURN RIGHT INTO , ACROSS THE BRIDGE INTO DANNHAUSER, TURN LEFT INTO MAIN RN ALONG THE FORWARD ROUTE IN REVERSE.
12.6	21004P2100FF10	047594 - DUNDEE TO LADYSMITH		
	PROCEED ALON R614, PROCEED N11 STRAIGHT RIGHT INTO ILLI CROWSHAW RC	IG VICTORIA STREET (R68), TURN RIGHT INTO KAR ALONG R614, TURN LEFT INTO R602, PROCEED AI O NEWCASTLE ROAD, PROCEED ALONG NEWCAS NG STREET TAXI RANK, OFFLOAD ONLY. PROCEEI	RL LANDMAN STRI LONG R602, TURN STLE ROAD, TURN D ALONG ILLING S SHT INTO LYELL R	ITH STREET, TURN RIGHT INTO VICTORIA STREET (R68), EET, PROCEED ALONG KARL LANDMAN STREET, TURN LEFT INTO I LEFT INTO N11, FOLLOW N11 TO LADYSMITH, PROCEED ALONG LEFT INTO WILLIS STREET, PROCEED WILLIS STREET, TURN STREET, TURN RIGHT INTO ALFRED STREET, TURN LEFT INTO OAD, PROCEED ALONG LYELL ROAD, AND TURN LEFT INTO TE IN REVERSE.

	tran	isport	GAZETTE
222	Departi		LGKZNG34-2023-NOV
	Transpo		
	Provinc	ce of KwaZulu-Natal	REGION: ALL
12.7	21004P2100FF10047595 - DU	JNDEE TO SITHEMBILE TOWNSHIP, GLENCOE	
	PROCEED ALONG VICTORIA R614, PROCEED ALONG R6 OFFLOAD, LOAD AND RETU	A STREET (R68), TURN RIGHT INTÓ KARL LANDMAN 14 INTO GLENCOE, TURN LEFT INTO BIGGAR STRE IRN ALONG THE FORWARD ROUTE IN REVERSE.	G SMITH STREET, TURN RIGHT INTO VICTORIA STREET (R68), STREET, PROCEED ALONG KARL LANDMAN STREET, TURN LEFT INTO ET OR UITHOEK STREET, ACROSS MAIN STREET TO SITHEMBILE,
12.8	21004P2100BF10047596 - DI		
	PROCEED ALONG VICTORIA INTO P50/3, PROCEED ALO	A STREET (R68), FOLLOW R68/R33, TURN RIGHT IN NG P50/3 TO NKANDLA TAXI RANK, OFFLOAD, LOAE	G SMITH STREET, TURN RIGHT INTO VICTORIA STREET (R68), O R68 FOLLOW R68 TO NQUTHU, TURN RIGHT AT NQUTHU (R68), RIGHT , AND RETURN ALONG THE FORWARD ROUTE IN REVERSE.
12.9		UNDEE TO JOHANNESBURG:	
	JOHANNESBURG, TURN RIC STREET, PROCEED WITH E STREET, TURN LEFT INTO C INTO WANDERES STREET FORWARD ROUTE IN REVE	GHT INTO M2, PROCEED WITH M2 OFFRAMP INTO ND STREET OFFRAMP INTO ANDERSON STREET, F COMMISSIONER STREET (R24), TURN RIGHT INTO F , TURN LEFT INTO NOORD STREET (JOHANNESBU RSE.	OUTE ABOVE UP TO N3 AT HEIDELBERG, FOLLOW N3 TO SIEMERT ROAD (M31), PROCEED WITH SIEMERT ROAD, INTO END ROCEED WITH ANDERSON STREET, TURN RIGHT INTO NUGGET IISSIK STREET (M9), TURN RIGHT INTO DE VILLIERS STREET, TURN LEFT RG RAILWAY TAXI RANK), OFFLOAD, LOAD AND RETURN ALONG THE
	N3 TOWARDS JOHANNESB PROCEED WITH SIEMERT F COMMISSIONER STREET (F	URG, FOLLOW N3 TO JOHANNESBURG, TURN RIGH ROAD, INTO END STREET, INTO ANDERSON STREE R24), TURN RIGHT INTO RISSIK STREET (M9), TURN	ABOVE UP TO N3 AT HEIDELBERG. AT HEIDELBERG TURN RIGHT INTO T INTO M2, PROCEED WITH M2 OFFRAMP INTO SIEMERT ROAD (M31), , TURN RIGHT INTO NUGGET STREET, TURN RIGHT INTO RIGHT INTO DE VILLIERS STREET, TURN LEFT WANDERERS STREET, ,ANK), OFFLOAD, LOAD AND RETURN ALONG FORWARD ROUTE
12.10	21004P2001BC10047608 - C SETTING DOWN OF PASSE		ON TO POINT WITHIN PROVINCE OF KZN ONLY. NO PICKING UP OR
12.11	FROM DUNDEE TAXI RANK PROCEED ALONG VICTORI, PROCEED ALONG R614, TU PROCEED ALONG R602, TU PROCEED TO COLENSO, B' PIETERMARITZBURG, TURN RIGHT INTO JABU NDLOVU	A STREET (R68), TURN RIGHT INTO KARL LANDMAN IRN LEFT INTO R602, FOLLOW R602 TO WASBANK, I IRN LEFT INTO N11, FOLLOW N11 TO LADYSMITH, T YPASSING COLENSO, TURN LEFT INTO R103, PROC N RIGHT AT BHAMBATHA (GREYTOWN ROAD) INTO	G SMITH STREET, TURN RIGHT INTO VICTORIA STREET (R68), STREET, PROCEED ALONG KARL LANDMAN, TURN LEFT INTO R614, OLLOW R602 TO WESSESNEK, FOLLOW R602 TO ELANDSLAAGTE, JRN LEFT INTO P32, TURN RIGHT INTO P325, PROCEED TO P544, EED TO FRERE, TURN LEFT INTO N3, PROCEED WITH N3 TO CHURCH STREET, TURN LEFT INTO MASUKWANA (EAST STREET), TURN EET, TURN LEFT INTO PIET-MARITZ STREET, TURN LEFT INTO PINE
	JABU NDLOVU (LOOP) STRE TERMINAL NO1 (CHURCH /	EET, RIGHT INTO BOSHOFF STREET, LEFT INTO PIE PINE) (KPC0031), AND RETURN INTO CHURCH STRI	URCH STREET, LEFT INTO MASUKWANA (EAST STREET), RIGHT INTO T- MARITZ STREET, LEFT INTO PINE STREET, TO CHURCH STREET EET, LEFT INTO WEST STREET, RIGHT INTO BERG STREET, RIGHT INTO D AND PROCEED ALONG THE REMAINDER OF THE FORWARD ROUTE IN
12.12	2207BP2207BP00050962 - D	UNDEE TO PEACEVALE/FORESTDALE	
	RIGHT INTO HAJEE JAMAL WITH HAJEE JAMAL STREE COMMERCIAL STREET STR	STREET, PROCEED ALONG HAJEE JAMAL STREET, T INTO FORESTDALE, OFFLOAD, LOAD. FROM FOR	IG SMITH STREET, TURN RIGHT INTO VICTORIA STREET (R68), TURN AND TURN RIGHT INTO PEACEVALE, OFFLOAD AND LOAD. PROCEED ESTDALE TURN RIGHT INTO COMMERCIAL STREET, PROCEED ALONG LSON STREET, TURN RIGHT INTO VICTORIA STREET (R68), PROCEED
12.13	FROM DUNDEE TAXI RANK INTO BROWNING STREET, A RIGHT INTO UNION STREET	AND PROCEED ALONG BROWNING STREET STRAID	G SMITH STREET, TURN LEFT INTO VICTORIA STREET (R68), TURN LEFT IHT INTO MPATI ROAD, OFFLOAD, LOAD. FROM MPATI ROAD TURN TO KARL LANDMAN STREET TO PICK N PAY CENTRE, OFFLOAD, LOAD. STREET TO SPAR, OFFLOAD, LOAD.
12.14	2202DH21004R10050923 - D	UNDEE TO DURBAN ALTERNATIVE ROUTE	
	MAIN ROAD (M31), TURN RI MAIN ROAD M31, PROCEED INTO J. S. MARWICK HIGHW DUTCH ROAD (M13), PROCI (M4) TURN LEFT INTO ALBE LOAD AND RETURN AS PEF ALTERNATIVE ROUTE	GHT INTO MOODLE STREET PINETOWN, AND OFFL WITH OLD MAIN ROAD, TURN RIGHT INTO STAPPL (AY (M13), PROCEED WITH J. S. MARWICK HIGHWA EED WITH OLD DUTCH ROAD STRAIGHT INTO ALICI RT STREET, THEN UMGENI ROAD, TURN LEFT INTO RETURN ROUTE BELOW AND THE REMAINDER OF	
	FROM DUNDEE TAXI RANK GREYTOWN, PROCEED TO GREYTOWN ROAD TO ONR ROAD (M31), PROCEED WIT STREET, TURN RIGHT INTO STAPPLETON ROAD (M5), T N3 OFFRAMP INTO OLD DU WITH ALICE STREET (M4) T OSBORNE STREET TO OSB ROUTE IN REVERSE. CONDITIONS/RESTRICTION PERMITTED ON THE RETUF RETURN ROUTE FROM DU	NEW HANOVER, AND PROCEED TO PIETERMÁRITZ AMP TO N3, PROCEED WITH N3, BYPASS CATO RIE H OLD MAIN ROAD (M31), TURN RIGHT INTO MODD OLD MAID ROAD (M31), PROCEED WITH OLD MAIN URN LEFT INTO J. S. MARWICK HIGHWAY (M13), PF TCH ROAD (M13), PROCEED WITH OLD DUTCH ROA URN LEFT INTO ALBERT STREET, THEN INTO UMGI ORNE TAXI RANK, OFFLOAD AND LOAD AND RETU IS NO PICKING UP OF PASSENGERS IS ALLOWED C RN JOURNEY BETWEEN DUNDEE AND DURBAN. BAON TO DUNDEE FROM OSBOURNE STREET TAXI	CEED TO TUGELA FERRY, PROCEED TO KEATS DRIFT, PROCEED TO BURG, ENTERING ALONG NEW GREYTOWN ROAD, PROCEED WITH NEW GE, PROCEED ALONG N3- OFF RAMP INTO M13, LEFT INTO OLD MAIN LE STREET PINETOWN, OFFLOAD ONLY. PROCEED WITH MOODLE ROAD M31, TURN RIGHT INTO STAPPLETON ROAD (M5) PROCEED WITH OCEED WITH J. S. MARWICK HIGHWAY (M13), INTO N3, PROCEED WITH D STRAIGHT INTO ALICE STREET, OFFLOAD ONLY AT YMCA. PROCEED IN ROAD, TURN LEFT INTO CRABBLE STREET, TURN LEFT INTO RN AS PER RETURN ROUTE AND THE REMAINDER OF THE FORWARD N THE FORWARD JOURNEY, NO SETTING DOWN OF PASSENGERS IS RANK INTO FIRST AVENUE JOIN EPSON ROAD, UMGENI ROAD INTO ND PROCEED ALONG N3 AND THE REMAINDER OF THE FORWARD
12.15	2207BP2207BP00050946 - D	UNDEE TO SIBONGILE TOWNSHIP	
	VICTORIA STREET (R68), TU		G SMITH STREET, PROCEED ALONG SMITH STREET, TURN RIGHT INTO ALONG CORNHILL STREET STRAIGHT INTO SIBONGILE. OFFLOAD, LOAD

		transport Department: Transport	GAZETTE LGKZNG34-2023-NOV			
-	And	Province of KwaZulu-Natal	REGION: ALL			
2.16	2207BP2207BP0	0050947 - DUNDEE TO RORKE'S DRIFT (VIA BON DOU/D	E WAAL).			
	PROCEED ALON	IG VICTORIA STREET (R68), TURN LEFT INTO WILSON S	ED ALONG SMITH STREET, TURN RIGHT INTO VICTORIA STREET (R68), STREET (R33), PROCEED ALONG WILSON STREET, FOLLOW R33, TURN LEFT HIYANE MISSION, OFF LOAD, LOAD AND RETURN ALONG THE FORWARD ROUTE			
2.17	2207BP2207BP0	0050948 - DUNDEE TO WASBANK				
	ALONG VICTOR		NG SMITH STREET, TURN RIGHT INTO VICTORIA STREET (R68), PROCEED -2 TO WASBANK, PROCEED ALONG P33-2, TURN LEFT INTO STATION STREET, 20 ROUTE IN REVERSE.			
2.18	2207BP2207BP0	0050950 - DUNDEE TO VRYHEID				
	WITH R68/33 BE RANK, OFFLOAD CRESCENT, TUP CRESCENT, PRO	COMING R33, PROCEED WITH R33(P34-3) TO VRYHEID O ONLY. FROM VRYHEID TAXI RANK TURN LEFT INTO C RN LEFT INTO RAILWAY STATION TAXI RANK, AND OFFI	D ALONG SMITH STREET, TURN LEFT INTO VICTORIA STREET (R68), PROCEED TOWN STRAIGHT INTO CHURCH STREET, TURN RIGHT INTO VRYHEID TAXI HURCH STREET, PROCEED ALONG CHURCH STREET STRAIGHT INTO STRETCH LOAD ONLY. FROM RAILWAY STATION TAXI RANK TURN RIGHT INTO STRECH HEID TAXI RANK, LOAD ONLY AND RETURN ALONG CHURCH STREET, INTO R33 REVERSE			
2.19	2207BP2207BP00050958 - DUNDEE TO DUNDEE HOSPITAL					
	VICTORIA STRE		D ALONG SMITH STREET, PROCEED ALONG SMITH STREET, TURN RIGHT INTO OCEED STRAIGHT INTO DUNDEE HOSPITAL, OFFLOAD, LOAD AND RETURN			
2.20	2207BP2207BP0	0050960 - DUNDEE TO STRATHMORE PARK				
		TAXI RANK TURN RIGHT INTO SMITH STREET, PROCEE TO STRATHMORE, OFFLOAD, LOAD AND RETURN ALON	D ALONG SMITH STREET, TURN RIGHT INTO VICTORIA STREET (R68), AND IG FORWARD ROUTE IN REVERSE.			
2.21	21004P2100F610	0047346 - DUNDEE TO NEWCASTLE				
	PROCEED ALON INTO R621 PRO TO NEWCASTLE	IG VICTORIA STREET (R68), TURN RIGHT INTO KARL LA CEED ALONG R621 TO HATTINGSPRUIT, FOLLOW R621 E OFF RAMP, LEFT TO NEWCASTLE (ALLEN STREET), P	D ALONG SMITH STREET, TURN RIGHT INTO VICTORIA STREET (R68), INDMAN STREET, PROCEED ALONG KARL LANDMAN, FOLLOW R68 TURN RIGHT TO DANNHAUSER, FOLLOW R621 TO N11, TURN RIGHT INTO N11, FOLLOW N11 ROCEED ALONG ALLEN STREET TURN LEFT INTO TERMINUS STREET, TAXI RANK, OFFLOAD, LOAD AND RETURN ALONG THE FORWARD ROUTE IN			

		transport Department: Transport Province of KwaZulu-Natal		GAZETTE LGKZNG34-2023-NOV REGION: ALL
1)	Application Nun	nber: APP0164909	2)	Gazette Number: LGKZNG34-2023-NOV
3)	Applicant: TN M ID NO. 79121906 Association: INS		4)	Applicant Address: PO BOX 1988 EMPANGENI 3880
5)	Existing Licence ID NO. 56021156	e Holder: SM NGUBANE 337082	6)	Existing Licence Holder Address: P O BOX 1988 EMPANGENI 3880
7)	Type of applicat LICENCE	tion: DECEASED TRANSFER AND NEW OPERATING	8)	Operating Licence Number: LGKZN0703000387
9)	Vehicle Type: M	INIBUS	10)	1 X 15 (SEATED) + 0 (STANDING)
11)	Region: KING C	ETSHWAYO		
12.1	2207W32207W30	00053133 - NSELENI TO RICHARDS BAY.		
		TAXI RANK INTO N2, INTO R34 AND PROCEED INTO RICHAR TO HABOUR, AND INTO RICHARDS BAY TAXI RANK AND RE		AND INTO BRACKEHAM ROAD, INTO ALTON ROAD, INTO BUSINESS
12.2	2207W32207441	0053135 - NSELENI TO MTUBATUBA		
	NSELENI TAXI R	ANK TURN LEFT INTO N2, PROCEED ALONG N2 AND TURN F	RIGHT IN	NTO R102 & PROCEED TO MTUBATUBA TAXI RANK AND RETURN.
12.3	2207W32100DX1	0053137 - NSELENI TO MKUZE		
	NSELENI INTO N	I2, PROCEED ALONG N2, TURN LEFT INTO MKHUZE TAXI RA	NK AND	RETURN.
12.4	2207W32100DX1	0053139 - NSELENI TO EMPANGENI		
	NSELENI TAXI RANK TO EMPANGENI TURN RIGHT JOINING N2 SOUTH DRIVING TO EMPANGENI RAIL, TURN RIGHT LEAVING N2 TO R34 ROAD TO EMPANGENI RAIL, TURN LEFT TO MAIN ROAD THEN TURN RIGHT BY USING TANNER ROAD, LEAVE TANNER ROAD STRAIGHT TO THE TAXI RANK AT EMPANGENI RAIL, THEN DRIVE TO EMPANGENI UP TOWN BY USING TANNER ROAD, TURN LEFT JOINING MAXWELL STREET, TURN LEFT TO EMPANGENI TAXI, RANK AND RETURN.			
12.5	2207W32100DX1	0053142 - NSELENI TO MKHOMA		
	FROM NSELENI RETURN.	TAXI RANK INTO BHEJANE ROAD, PROCEED ALONG BHEJA	NE, PAS	S MKHOMA (PICK UP PASSENGERS), MKHOMA TAXI RANK AND
12.6	2207W32100DX1	0053144 - NSELENI TO KWANGWANASE		
12.0		0053144 - NSELENI TO KWANGWANASE		

		transport Department: Transport Province of KwaZulu-Natal		GAZETTE LGKZNG34-2023-NOV REGION: ALL
1)	Application Nun	nber: APP0165567	2)	Gazette Number: LGKZNG34-2023-NOV
3)	Applicant: SJ N ID NO. 62071556 Association: HL		4)	Applicant Address: P.O. BOX 665 HLUHLUWE KWAZULU-NATAL 3960
5)	Existing Licence ID NO. NOT APP	e Holder: NOT APPLICABLE PLICABLE	6)	Existing Licence Holder Address: NOT APPLICABLE
7)	Type of applicat	ion: NEW OPERATING LICENCE	8)	Operating Licence Number: LGKZN0603000590
9)	Vehicle Type: M	INIBUS	10)	1 X 15 (SEATED) + 0 (STANDING)
11)	Region: UMKHA	NYAKUDE		
12.1	FROM HLUHLUV			N LEFT ONTO N2 ROAD, PASS BUSHLANDS AREA, MFEKAYI, BA TOWN TAXI RANK AND RETURN USING THE SAME ROUTE.
12.2	FROM HLUHLUV MBONAMBI ARE		ONTO D342 F	ONTO N2 ROAD PROCEED TO MTUBA, KWAMSANE, MFOLOZI, ROAD, RICHARDSBAY, TURN RIGHT ONTO N2 ROAD, PASS NSEZI
12.3	2207TM2206LS10051956 - HLUHLUWE TO DURBAN FROM HLUHLUWE TOWN, USING THE SAME ROUTE AS ABOVE ON N2 ROAD, PASS EMPANGENI RAIL, DLANGEZWA, ON R102 ROAD PASS MTHUNZINI TURN LEFT ONTO R66 ROAD, GINGINDLOVU PROCEED TO DOKODWENI, TURN RIGHT ONTO N2 ROAD, TURN LEFT TO TUGELA PLAZA AND RIGHT ONTO 258 ROAD MADADENI, PROCEED TO N2 ROAD, TURN RIGHT ONTO R74 ROAD, TURN RIGHT ONTO D233 ROAD, PROCEED ONTO R102 ROAD, PASS ESHAKA VILLAGE, PROCEED ONTO M4 ROAD BALLITO, PROCEED ONTO N2 ROAD, PASS M43 ROAD TONGAAT.			
12.4			12 ROAD, PASS	S NGWENI, MHLOSINGA, BAYALA, TURN RIGHT ONTO TO MKHUZE

		transport Department: Transport Province of KwaZulu-Natal		GAZETTE LGKZNG34-2023-NOV REGION: ALL
1)	Application Nur	nber: APP0164704	2)	Gazette Number: LGKZNG34-2023-NOV
3)	Applicant: MO N ID NO. 6410095 Association: ME		4)	Applicant Address: P.O. BOX 207 MBAZWANA KWAZULU-NATAL
5)	Existing Licenc ID NO. NOT APF	e Holder: NOT APPLICABLE PLICABLE	6)	3974 Existing Licence Holder Address: NOT APPLICABLE
7)	Type of application	tion: NEW OPERATING LICENCE	8)	Operating Licence Number: LGKZN0603000322
9)	Vehicle Type: N	IINIBUS	10)	1 X 15 (SEATED) + 0 (STANDING)
11)	Region: UMKHA	ANYAKUDE	-	
12.1	22079A2207TM1	0053140 - MBAZWANA TO HLUHLUWE		
	FROM MBAZWA	NA TAXI RANK TO HLUHLUWE TAXI RANK : TURN LEFT	INTO R22 ALC	DNG HLUHLUWE TAXI RANK.
12.2	22079A2207XJ10	0053132 - 2. FROM MBAZWANA TAXI RANK EMPANGENI	TAXI RANK.	
	TURN LEFT INTO R22, THEN LEFT INTO N2 PROCEED ALONG N2, TURN RIGHT INTO R102, THEN LEFT INTO TANNER ROAD AND TURN RIGHT AND ALONG MORRIS ROAD AND TURN LEFT INTO EMPANGENI TAXI RANK.			
12.3	22079A11008Z10	0151378 - MBAZWANA TO JOHANNESBURG		
	MBAZWANA TAXI ASSOCIATION TO GP RANK, GAUTENG. FROM MBAZWANA TAXI ASSOCIATION TURN LEFT D447 INTO JOZINI, WE PROCEED STRAIGHT ONTO R522/58 VIA NKONKONI AND TURN RIGHT ONTO N2 NORTH VIA PHONGOLA VIA TSHELEJUBA HOSPITAL, VIA MAHAMBA AND THE END OF N2/START N17 VIA EMELO PROCEED TO N17 BETHAL VIA TRICHARDT VIA KING ROASE VIA LESLEY, VIA SPRINGS VIA BENONI VIA GERMISTON, TAKE COMMERCIAL STREET STRAIGHT AND RIGHT TO WALMARUS STREET AND TURN TO WANDERERS STREET TO THE PARK CITY RANK NO 1 AND RETURN THE SAME WAY.			
12.4		0053130 - MBAZWANA TAXI RANK TO DURBAN		
		IK TURN LEFT TO R22 ALONG N2 DIRECT TO TURN LEF R102 DROP THE PASSENGER AT YMCA	T TO M41 ALC	DNG TURN LEFT TO M4 ALONG TURN RIGHT TO M17 W GRAY ROAD
12.5	22079A22079A0	0053134 - MBAZWANA TO MSELENI HOSPITAL		
	FROM MBAZWA THE SAME ROU		R22 ALONG	TURN RIGHT TO D 1885 TO MSELENI HOSPITAL AND RETURN TO
12.6	22079A22074410	0053136 - MBAZWANA TO MTUBATUBA		
	FROM MBAZWA TAXI RANK.	NA TAXI RANK TO MTUBATUBA TAXI RANK, TURN LEFT	TO R22 ALO	NG TO R543 TURN LEFT TO N2 AND LEFT TO SOMKHELE ROAD TO
12.7	22079A2201EM0	00053138 - MBAZWANA TO MANGUZI		
	FROM MBAZWA	NA TAXI RANK TO MANGUZI TAXI RANK, TURN RIGHT T	O R22 ALONO	G TO MANGUZI TAXI RANK AND RETURN TO THE SAME ROUTE.
12.8	22079A2100DX1	0053141 - MBAZWANA TO UMKUZE		
L	FROM MBAZWA	NA TAXI RANK TO MKHUZE TAXI RANK, TURN RIGHT AN	ND TURN LEF	T TO D234 ALONG TO MKHUZE.
12.9	22079A2201EM0	00053145 - MBAZWANA TO SODWANA BAY	-	
	FROM MBAZWA	NA TAXI RANK,TURN LEFT TO AN UNNUMBERED ROAD	TO SODWAN	Α
12.10	FROM MBAZWA		IT INTO BULL	LUHLUWE TURN LEFT INTO N2 PASS MTUBATUBA, THEN TURN ION BOULEVARD AND THAN TURN RIGHT INTO KRUGER RAND NGERS USING THE SAME ROUTES.
12.11	FROM MBAZWA INTO R522/58 P/ TSHELEJUBA H	ASS JOZINI OLD SHOPPING CENTRE, NKONKONI PROC	EED AND RIG 2 THAN JOIN	TRAIGHT JOIN P449 PROCEED PASS JOZINI MALL, THEN TURN LEFT HT INTO N2 NORTH STRAIGHT UP TO PHONGOLA PASS N17 PASS ERMELO TURN RIGHT INTO N11 PASS HEDRIN UP TO TES.

		transport		GAZETTE
2		Department:		
		Transport		
	ALASSERIES SALE	Province of KwaZulu-Natal		REGION: ALL
1)	Application Nun	nber: APP0164396	2)	Gazette Number: LGKZNG34-2023-NOV
3)	Applicant: ZN M ID NO. 59111507 Association: UM ASSOCIATION		4)	Applicant Address: EKUNQOBENI AREA MAPHUMULO 4470
5)	Existing Licence ID NO. 61011752	e Holder : TR MHLONGO 279082	6)	Existing Licence Holder Address: 56 GRACE STREET FAIRVIEW JOHANNESBURG KWA-ZULU NATAL 2001
7)	Type of applicat	ion: DECEASED TRANSFER AND NEW OPERATING	8)	Operating Licence Number: LKNKZN0151799
9)	Vehicle Type: M		10)	1 X 9-16 (SEATED) + 0 (STANDING)
11)	Region: GREAT	ER NORTH		
12.1	2206U82206LS00054238 - CENTENARY ROAD TO UMHLANGA ROCKS FROM TAXI RANK ON MARKET ROAD, LEFT INTO ALICE STREET, INTO OLD FORT ROAD, LEFT INTO NMR AVENUE, LEFT INTO STANGER STREET INTO M4, INTO NORTHWAY, RIGHT INTO BEACHWAY, LEFT INTO KENSINGTON DRIVE, INTO NEWPORT AVENUE, INTO WILLIAM CAMPBELL DRIVE, LEFT INTO ADDISON DRIVE, AND CONTINUE TO UMHLANGA ROCKS DRIVE. RETURN ALONG ADDISON DRIVE , RIGHT INTO WILLIAM CAMPBELL DRIVE , INTO NEWPORT AVENUE , INTO KENSINGTON DRIVE , RIGHT INTO MARGARET MAYTOM AVENUE AND PROCEED TO UMHLANGA ROCKS DRIVE AND RETURN TO APPROVED RANK.			
12.2	2206LS2206LS00054240 - REDHILL TO LA LUCIA FROM AN APPROVED TAXI RANK ON BLACKBURN ROAD (RED HILL) ALONG BLACKBURN ROAD, INTO NORTHWAY, LEFT INTO BEACHWAY, LEFT INTO KENSINGTON DRIVE, INTO NEWPORT AVENUE, RIGHT INTO AUBREY DRIVE, LEFT INTO DAVID AVENUE, LEFT INTO BREAMER AVENUE, RIGHT INTO ARMSTRONG AVENUE, AND PROCEED TO LA-LUCIA RANK, OPPOSITE LA-LUCIA MALL FROM LA-LUCIA TAXI RANK INTO ARMSTRONG AVENUE RIGHT IN WILLIAM CAMPBELL DRIVE, LEFT INTO ADDISON DRIVE LEFT INTO UMHLANGA ROCKS DRIVE, LEFT INTO NORTHWAY, INTO N.M. AVENUE INTO WALNUT ROAD, RIGHT INTO MANSFIELD ROAD, RIGHT INTO MARKET ROAD AND PROCEED TO RANK ON MARKET ROAD, RETURN ROUTE SAME AS 1.			
12.3	2206LS2206LS00	0054243 - 3. UMHLANGA ROCKS TO DURBAN CBD.		
	INTO TANAGER RIGHT INTO LAGOON DRIVE, RIGHT INTO LIGHTHOUSE ROAD RIGHT INTO UMHLANGA ROCKS DRIVE, LEFT INTO ADDISON DRIVE, PROCEED TO LA-LUCIA TAXI RANK, FROM LA LUCIA TAXI RANK INTO ARMSTRONG AVENUE, LEFT INTO WILLIAM CAMPBELL DRIVE, INTO NEWPORT AVENUE, INTO KENSINGTON DRIVE, RIGHT INTO BEACH WAY, LEFT INTO NORTHWAY, INTO N.M.R AVENUE, INTO WALNUT ROAD, RIGHT INTO ORDINANCE ROAD, INTO LEOPOLD STREET, RIGHT INTO WARWICK AVENUE, INTO MARKET ROAD AND PROCEED TO THE RANK ON CENTENARY ROAD AND RETURN ALONG THE SAME ROUTE.			
12.4	2206LS2206LS00	0054244 - 4. UMHLANGA VIA LA LUCIA TO DURBAN CBD.		
	INTO TANAGER WAY, RIGHT INTO LAGOON DRIVE, RIGHT INTO LIGHTHOUSE ROAD, RIGHT INTO UMHLANGA ROCKS DRIVE, LEFT INTO ADDISON DRIVE, LEFT INTO WILLIAM CAMPBELL DRIVE, RIGHT INTO ARMSTRONG AVENUE AND PROCEED TO LA LUCIA TAXI RANK, BACK INTO ARMSTRONG AVENUE AND PROCEED TO LA LUCIA TAXI RANK, BACK INTO ARMSTONG AVENUE, LEFT INTO BREAMAR AVENUE, RIGHT INTO DAVID AVENUE, RIGHT INTO AUBREY DRIVE, LEFT INTO NEWPORT AVENUE, INTO KENSINGTON DRIVE, RIGHT INTO BEACHWAY, RIGHT INTO NORTHWAY, INTO BLACKBURN ROAD, AND LEFT INTO NORTHCOAST ROAD INTO UMGENI ROAD, RIGHT INTO LEOPOLD STREET, RIGHT INTO WARWICK AVENUE AND PROCEED TO THE RANK IN CENTENARY ROAD.			
12.5	2206LS2206LS00	0054245 - 5. UMHLANGA VIA REDHILL TO DURBAN CBD.		
	FROM: TANAGER WAY TO AN APPROVED TAXI RANK IN DURBAN INTO DURBAN, INTO TANAGER WAY, LEFT INTO LAGOON DRIVE4, LEFT INTO NEWLANDS DRIVE, RIGHT INTO PARK DRIVE, LEFT INTO PROTLAND DRIVE, INTO HERALD, LEFT INTO CAMPBELL DRIVE, RIGHT INTO HERRWOOD DRIVE, INTO UMHLANGA ROCKS DRIVE, RIGHT INTO NORTHWAY, INTO BLACK BURN ROAD, LEFT INTO NORTH COAST ROAD, INTO UMGENI ROAD, RIGHT INTO LEOPOLD STREET, RIGHT INTO WARWICK AVENUE, INTO CENTENARY ROAD, TURN RIGHT AND PROCEED TO THE RANK ON CENTENARY ROAD.			
12.6	2206LS2206LS00	0054247 - 6. UMHLANGA VIA SOLDIERS WAY TO CENTENARY	ROAD	
	FROM TANAGER WAY TO AN APPROVED TAXI RANK IN DURBAN, INTO TANAGER WAY, RIGHT INTO LAGOON DRIVE, RIGHT INTO LIGHTHOUSE ROADS, LEFT INTO THE M4 , ALONG THE M4 , INTO STANGER STREET, RIGHT INTO ORDANANCE ROAD , INTO LEOPOLD STEET, RIGHT INTO WARWICK AVENUE , INTO CENTENARY ROAD, TURN RIGHT AND PROCEED TO THE RANK ON CENTENARY ROAD.			

1		transport		GAZETTE
2		Department:		
		Transport Province of KwaZulu-Natal		REGION: ALL
	SURA SURA			
· · /	••	nber: APP0164390	2)	Gazette Number: LGKZNG34-2023-NOV
	Applicant: ZN M ID NO. 59111507 Association: UN ASSOCIATION		4)	Applicant Address: EKUNQOBENI AREA MAPHUMULO 4470
	Existing Licence ID NO. 61011752	e Holder: TR MHLONGO 279082	6)	Existing Licence Holder Address: 56 GRACE STREET FAIRVIEW JOHANNESBURG KWA-ZULU NATAL 2001
	Type of applicat	tion: DECEASED TRANSFER AND NEW OPERATING	8)	Operating Licence Number: LKNKZN0151961
	Vehicle Type: M		10)	1 X 9-16 (SEATED) + 0 (STANDING)
,	Region: GREAT			
12.1	2206U82206LS00054238 - CENTENARY ROAD TO UMHLANGA ROCKS FROM TAXI RANK ON MARKET ROAD, LEFT INTO ALICE STREET, INTO OLD FORT ROAD, LEFT INTO NMR AVENUE, LEFT INTO STANGER STREET INTO M4, INTO NORTHWAY, RIGHT INTO BEACHWAY, LEFT INTO KENSINGTON DRIVE, INTO NEWPORT AVENUE, INTO WILLIAM CAMPBELL DRIVE, LEFT INTO ADDISON DRIVE, AND CONTINUE TO UMHLANGA ROCKS DRIVE. RETURN ALONG ADDISON DRIVE , RIGHT INTO WILLIAM CAMPBELL DRIVE, INTO NEWPORT AVENUE , INTO KENSINGTON DRIVE , RIGHT INTO MARGARET MAYTOM AVENUE AND PROCEED TO UMHLANGA ROCKS DRIVE AND RETURN TO APPROVED RANK.			
12.2	2206LS2206LS00054240 - REDHILL TO LA LUCIA FROM AN APPROVED TAXI RANK ON BLACKBURN ROAD (RED HILL) ALONG BLACKBURN ROAD, INTO NORTHWAY, LEFT INTO BEACHWAY, LEFT INTO KENSINGTON DRIVE, INTO NEWPORT AVENUE, RIGHT INTO AUBREY DRIVE, LEFT INTO DAVID AVENUE, LEFT INTO BREAMER AVENUE, RIGHT INTO ARMSTRONG AVENUE, AND PROCEED TO LA-LUCIA RANK, OPPOSITE LA-LUCIA MALL FROM LA-LUCIA TAXI RANK INTO ARMSTRONG AVENUE RIGHT IN WILLIAM CAMPBELL DRIVE, LEFT INTO ADDISON DRIVE LEFT INTO UMHLANGA ROCKS DRIVE, LEFT INTO NORTHWAY, INTO N.M.R AVENUE RIGHT WALNUT ROAD, RIGHT INTO MANSFIELD ROAD, RIGHT INTO MARKET ROAD AND PROCEED TO RANK ON MARKET ROAD, RETURN ROUTE SAME AS 1.			
12.3	2206LS2206LS00	0054243 - 3. UMHLANGA ROCKS TO DURBAN CBD.		
	INTO TANAGER RIGHT INTO LAGOON DRIVE, RIGHT INTO LIGHTHOUSE ROAD RIGHT INTO UMHLANGA ROCKS DRIVE, LEFT INTO ADDISON DRIVE, PROCEED TO LA-LUCIA TAXI RANK, FROM LA LUCIA TAXI RANK INTO ARMSTRONG AVENUE, LEFT INTO WILLIAM CAMPBELL DRIVE, INTO NEWPORT AVENUE, INTO KENSINGTON DRIVE, RIGHT INTO BEACH WAY, LEFT INTO NORTHWAY, INTO N.M.R AVENUE, INTO WALNUT ROAD, RIGHT INTO ORDINANCE ROAD, INTO LEOPOLD STREET, RIGHT INTO WARWICK AVENUE,INTO MARKET ROAD AND PROCEED TO THE RANK ON CENTENARY ROAD AND RETURN ALONG THE SAME ROUTE.			
12.4	2206LS2206LS00	0054244 - 4. UMHLANGA VIA LA LUCIA TO DURBAN CBD.		
	INTO TANAGER WAY, RIGHT INTO LAGOON DRIVE, RIGHT INTO LIGHTHOUSE ROAD, RIGHT INTO UMHLANGA ROCKS DRIVE, LEFT INTO ADDISON DRIVE, LEFT INTO WILLIAM CAMPBELL DRIVE, RIGHT INTO ARMSTRONG AVENUE AND PROCEED TO LA LUCIA TAXI RANK, BACK INTO ARMSTRONG AVENUE AND PROCEED TO LA LUCIA TAXI RANK, BACK INTO ARMSTRONG AVENUE, LEFT INTO BREAMAR AVENUE, RIGHT INTO DAVID AVENUE, RIGHT INTO AUBREY DRIVE, LEFT INTO NEWPORT AVENUE , INTO KENSINGTON DRIVE, RIGHT INTO BEACHWAY, RIGHT INTO NORTHWAY, INTO BLACKBURN ROAD, AND LEFT INTO NORTHCOAST ROAD INTO UMGENI ROAD, RIGHT INTO LEOPOLD STREET, RIGHT INTO WARWICK AVENUE AND PROCEED TO THE RANK IN CENTENARY ROAD.			
12.5	2206LS2206LS00	0054245 - 5. UMHLANGA VIA REDHILL TO DURBAN CBD.		
	NEWLANDS DRI DRIVE , INTO UN	/IHLANGA ROCKS DRIVE , RIGHT INTO NORTHWAY , INTO BL DPOLD STREET , RIGHT INTO WARWICK AVENUE, INTO CEN	, INTO H ACK BUI	ERALD, LEFT INTO CAMPBELL DRIVE, RIGHT INTO HERRWOOD RN ROAD, LEFT INTO NORTH COAST ROAD, INTO UMGENI ROAD,
12.6	2206LS2206LS00	0054247 - 6. UMHLANGA VIA SOLDIERS WAY TO CENTENARY	ROAD	
	LEFT INTO THE	R WAY TO AN APPROVED TAXI RANK IN DURBAN, INTO TANA M4 , ALONG THE M4 , INTO STANGER STREET, RIGHT INTO CENTENARY ROAD, TURN RIGHT AND PROCEED TO THE RA	ORDANA	

	transport Department: Transport Province of KwaZulu-Natal		GAZETTE LGKZNG34-2023-NOV REGION: ALL
1)	Application Number: APP0165249	2)	Gazette Number: LGKZNG34-2023-NOV
3)	Applicant: RE NGCOBO ID NO. 6311020587080 Association: NOT AVAILABLE	4)	Applicant Address: 030232 HOUSE NUMBER JOLIVET LOCATION HIGHFLATS 3306
5)	Existing Licence Holder: NOT APPLICABLE ID NO. NOT APPLICABLE	6)	Existing Licence Holder Address: NOT APPLICABLE
7)	Type of application: NEW OPERATING LICENCE	8)	Operating Licence Number: NOTAVAILABLE
9)	Vehicle Type: MINIBUS	10)	1 X 15 (SEATED) + 0 (STANDING)
11)	Region: UMGUNGUNDLOVU		
12.1	KZPRERC2948440 - SCHOLARS AND THEIR PERSONAL EFFECTS: HOUSE NO.030232 NGCOBO RESIDENCE TO SPHAPHEME HIGH SCHOOL THE VEHICLE START AT HOME HOUSE NO.030232 NGCOBO RESIDENCE TURN LEFT TO JOIN R612 PROCEED STRAIGHT PICK UP 2 LEARNERS DONCABE RESIDENCE PROCEED STRAIGHT TURN RIGHT TO JOIN NHLEWUKENI ROAD PROCEED STRAIGHT PICK UP 3 LEARNERS AT PHUNGULA RESIDENCE PROCEED STRAIGHT PICK UP 4 LEARNERS AT NGCONGO RESIDENCE PROCEED STRAIGHT PASS BOXER PUNCH PROCEED STRAIGHT PICK UP 2 LEARNERS AT MKHIZE RESIDENCE PROCEED STRAIGHT PASS JOLIVET SKILL CENTRE PROCEED STRAIGHT PASS KENTERTONE SHOP NKONTWANA RESIDENCE PROCEED STRAIGHT PICK UP 2 LEARNERS AT NTINGUNI RESIDENCE PROCEED STRAIGHT PASS KENTERTONE SHOP PROCEED STRAIGHT TURN LEFT TO JOIN DUMISA ROAD PROCEED STRAIGHT AT SPHAPHEME HIGH SCHOOL DROP OFF ALL LEARNERS. THEN GO BACK TO PARK THE VEHICLE AND WAIT FOR THE DEPARTURE USE THE SAME. ROUTE IN THE AFTERNOON TO PICK UP AND DROP OFF ALL LEARNERS.		

		transport Department: Transport Province of KwaZulu-Natal		GAZETTE LGKZNG34-2023-NOV REGION: ALL
1)	Application Nun	nber: APP0165248	2)	Gazette Number: LGKZNG34-2023-NOV
3)	Applicant: GM E ID NO. 58122758 Association: NC	381087	4)	Applicant Address: PO BOX 637 IXOPO KWAZULU NATAL
5)	Existing Licence ID NO. NOT APF	e Holder: NOT APPLICABLE PLICABLE	6)	3276 Existing Licence Holder Address: NOT APPLICABLE
7)	Type of applicat	ion: NEW OPERATING LICENCE	8)	Operating Licence Number: NOTAVAILABLE
9)	Vehicle Type: M	INIBUS	10)	1 X 15 (SEATED) + 0 (STANDING)
11)	Region: UMGUN	IGUNDLOVU		
12.1	DLADLA RESIDE THE VEHICLE ST 2 LEARNERS AT PROCEED STRA STRAIGHT PICK TURN RIGHT TO QUANY HEIGHT STRAIGHT AT LI THEN GO BACK	DLAMINI RESIDENCE PROCEED PICK UP 2 LEARNERS AT (IGHT PICK UP 1 LEARNER AT NGWANE RESIDENCE PROCE UP 2 LEARNERS AT MNCWABE RESIDENCE PROCEED STF JOIN R56 PROCEED STRAIGHT PASS IXOPO TOWN PROCE PROCEED STRAIGHT TURN TO JOIN PETER HOFF ROAD PI TTLE FLOWER COMBINED SCHOOL DROP OFF ALL LEARNE	DENCE T GEBASHE EED STR/ AIGHT P EED STR/ ROCEED ERS .	URN LEFT TO JOIN NOKWEJA ROAD PROCEED STRAIGHT PICK UP RESIDENCE PROCEED STRAIGHT PASS NOKWEJA CLINIC AIGHT PICK UP 1 LEARNER AT MBANJWA RESIDENCE PROCEED ICK UP 2 LEARNERS AT MSINGA RESIDENCE PROCEED STRAIGHT NGHT TURN RIGHT TO JOIN R612 PROCEED STRAIGHT PASS

		transport Department: Transport Province of KwaZulu-Natal		GAZETTE LGKZNG34-2023-NOV REGION: ALL	
1)	Application Nun	nber: APP0164029	2)	Gazette Number: LGKZNG34-2023-NOV	
3)	ID NO. 2023/939	COND TRY TRADING 028/07 HWEZI LOCAL AND LONG DISTANCE TA	4)	Applicant Address: PO BOX 1553 PONGOLA 3170	
5)	Existing Licence ID NO. 73071953	e Holder: SIZO THEMBA SITHOLE 353083	6)	Existing Licence Holder Address: P O BOX 1553 PONGOLA 3170	
7)	Type of applicat	ion: RENEWAL AND NORMAL TRANSFER	8)	Operating Licence Number: LGKZN0803000094	
9) 11)	Vehicle Type: M Region: ZULULA		10)	1 X 14 (SEATED) + 0 (STANDING)	
12.1	2100HB2100HB0	0052390 - PONGOLA TO ONVERWACHT			
	FROM PONGOL	A TAXI RANK, TURN LEFT JOIN NAUDE STREET, TURN RIGH		IVERWACHT AND RETURN.	
12.2	2100HB2100HB0	0052391 - PONGOLA TO PONGOLA SUGAR MILL			
	FROM PONGOL	A TAXI RANK, TURN LEFT JOIN N2, PROCEED AND TURN RIG	AHT TO I	PONGOLA SUGAR MILL AND RETURN.	
12.3	2100HB2100HB0	0052392 - PONGOLA TO KWANGWANASE			
	TURN LEFT JOIN		F), TUR	D TO GOLELA BOARDER POST AND RETURN TO THE CROSSING, N LEFT JOINING JOZINI ROAD AND PROCEED TO JOZINI TOWN, ROCEED INTO KWANGANASE TAXI RANK AND RETURN.	
12.4	2100HB22076I10	052393 - PONGOLA TO NONGOMA			
		A TAXI RANK, TURN LEFT INTO N2 AND RIGHT INTO R66, PR ULUNDI CITY COMPLEX TAXI RANK AND RETURN.	OCEED	TO MAGUDU TOWN AND PROCEED TO NONGOMA TOWN AND	
12.5	2100HB2100M11	0052394 - PONGOLA TO VRYHEID			
	VRYHEID, R69, 1	A TAXI RANK TURN LEFT INTO N2 AND RIGHT TO R66, PROC FURN INTO CHURCH STREET IN VRYHEID, TURN RIGHT INTO XI RANK AND RETURN.	EED TO CICIL I	MAGUDU TOWN AND TURN RIGHT TO R60 AND PROCEED TO EMME STREET, TURN LEFT INTO UTRECHT STREET AND PROCEED	
12.6	2100HB2100F510	0052396 - PONGOLA TO NEWCASTLE			
	PAULPIETTERSE	A TAXI RANK, TURN RIGHT INTO N2, PROCEED AND TURN LL BURG, MPEVANE, BLOEDRIVER, TURN RIGHT INTO R34, PRO IGHT INTO NEWCASTLE TAXI RANK AND RETURN.	EFT JOII OCEED	N COMMONDALE ROAD, TURN LEFT INTO R33 TO AND TURN LEFT TO UTRECHT, JOIN MADADENI ROAD, PROCEED	
12.7	2100HB2100H31	0052397 - PONGOLA TO PIETERMARITZBURG			
	BLOODRIVER, D N3, PROCEED T	A TAXI RANK, TURN RIGHT INTO N2, PROCEED TO COMMON UNDEE, JOIN R68 AND PROCEED TO N11, TURN LEFT INTO O ESTCOURT, MOOIRIVER, HOWICK, PROCEED AND TURN (3URG CITY AND PROCEED TO CHURCH STREET AND RETUR	FIRST F	TURN LEFT INTO R33, TO PAULPIETTERSBURG, VRYHEID, IOBOTS AND PROCEED, TURN RIGHT INTO R74, TURN LEFT INTO GREYTOWN ROAD, TURN RIGHT TO THE FIRST ROBOTS INTO	
12.8	2207WK2100HB0	00052389 - NCONTSHANE TO PONGOLA.			
		ANE TAXI RANK B TURN RIGHT TO P343, PROCEED TO ONVE NGOLA TAXI RANK AND RETURN.	ERWACH	HT ROAD, AND TURN RIGHT PROCEED TO NAUDE STREET; TURN	
12.9	2100HB11008Z10	0052399 - PONGOLA TO JOHANNESBURG			
	LEANDRA, DEVO	A TAXI RANK, TURN RIGHT INTO N2, PROCEED TO PIET RET)N, SPRINGS, BENONI, GERMISTON, PROCEED TO M1, TURN JOHANNESBURG PARK CITY TAXI RANK NO-2 AND RETURN	V LEFT I	VELO, JOIN N17,PROCEED TO BETHAL, TRICHARDT, KINROSS, NTO RISSIK STREET , TURN RIGHT INTO DEVILARS STREET AND	
12.10	2100HB21004R1	0052395 - PONGOLA TO DURBAN			
	THE N2 AT MOU		GHT AT	CEED TO HLUHLUWE , MTUBATUBA, EMPANGENI ON N2, LEAVING THE FIRST INTERSECTION TO ARGYLE ROAD, TURN RIGHT AT THE MANK AND RETURN.	
12.11	2100HB2100HB0	0052398 - PONGOLA TO PIET RETIEF.			
	FROM PONGOL	A TAXI RANK, TURN RIGHT INTO N2, PROCEED TO PIET RET	IEF, TUF	RN LEFT INTO PIET RETIEF TAXI RANK AND RETURN.	
12.12	FROM PONGOL/ KWALUBISI PIC/ ITSHELEJUBA P PASSENGERS, (PASSENGERS, F	KZPRERC2796981 - PONGOLA TO NTUMBANE (KWAMASHAYA TAXI RANK) FROM PONGOLA TAXI RANK, TURN RIGHT INTO N2 AND PROCEED TO MADANYINI PICK UP AND DROP PASSENGERS, PROCEED WITH N2 TO KWALUBISI PICK UP AND DROP PASSENGERS, PROCEED WITH N2 TO GODLWAYO PICK UP AND DROP PASSENGERS, PROCEED WITH N2 TO ITSHELEJUBA PICK UP AND DROP PASSENGERS CONTINUE WITH N2, LEAVE N2 AND TURN LEFT TO D1867 TO BELGRADE PICK UP AND DROP PASSENGERS, CONTINUE WITH D1867 TO KHIPHUNYAWO PICK UP AND DROP PASSENGERS, LEAVE D1867 AND TURN LEFT TO D1869 PICK AND DROP PASSENGERS, PROCEED AND TURN RIGHT TO KWAMASHAYA TAXI RANK DROP AND PICK PASSENGERS RETURN TO PONGOLA USING THE SAME ROUTE AND PICKING AND DROPPING PASSENGERS ALONG THE ROUTE.			

		transport Department: Transport Province of KwaZulu-Natal		GAZETTE LGKZNG34-2023-NOV REGION: ALL			
1)	Application Nun	nber: APP0164024	2)	Gazette Number: LGKZNG34-2023-NOV			
3)	Applicant: SE ID NO. 2023/939	COND TRY TRADING	4)	Applicant Address: PO BOX 1553 PONGOLA 3170			
5)	Existing Licence ID NO. 73071953	e Holder: SIZO THEMBA SITHOLE 353083	6)	Existing Licence Holder Address: P O BOX 1553 PONGOLA 3170			
7)	Type of applicat	ion: RENEWAL AND NORMAL TRANSFER	8)	Operating Licence Number: LGKZN0803000013			
9) 11)	Vehicle Type: M Region: ZULULA		10)	1 X 15 (SEATED) + 0 (STANDING)			
12.1	2100HB2100HB0	0052390 - PONGOLA TO ONVERWACHT					
	FROM PONGOL	A TAXI RANK, TURN LEFT JOIN NAUDE STREET, TUF	N RIGHT TO ON	IVERWACHT AND RETURN.			
12.2		2100HB2100HB00052391 - PONGOLA TO PONGOLA SUGAR MILL					
	FROM PONGOLA TAXI RANK, TURN LEFT JOIN N2, PROCEED AND TURN RIGHT TO PONGOLA SUGAR MILL AND RETURN.						
12.3							
	TURN LEFT JOIN	N2, PROCEED TO INKONKONI CROSSING (JOZINI T	URN OFF), TUR	D TO GOLELA BOARDER POST AND RETURN TO THE CROSSING, N LEFT JOINING JOZINI ROAD AND PROCEED TO JOZINI TOWN, ROCEED INTO KWANGANASE TAXI RANK AND RETURN.			
12.4	2100HB22076I10	2100HB22076I10052393 - PONGOLA TO NONGOMA					
		A TAXI RANK, TURN LEFT INTO N2 AND RIGHT INTO ULUNDI CITY COMPLEX TAXI RANK AND RETURN.	R66, PROCEED	TO MAGUDU TOWN AND PROCEED TO NONGOMA TOWN AND			
12.5	2100HB2100M110052394 - PONGOLA TO VRYHEID						
	VRYHEID, R69, 1			MAGUDU TOWN AND TURN RIGHT TO R60 AND PROCEED TO EMME STREET, TURN LEFT INTO UTRECHT STREET AND PROCEED			
12.6	2100HB2100F51	0052396 - PONGOLA TO NEWCASTLE					
	PAULPIETTERSI	A TAXI RANK, TURN RIGHT INTO N2, PROCEED AND BURG, MPEVANE, BLOEDRIVER, TURN RIGHT INTO IGHT INTO NEWCASTLE TAXI RANK AND RETURN.		N COMMONDALE ROAD, TURN LEFT INTO R33 TO AND TURN LEFT TO UTRECHT, JOIN MADADENI ROAD, PROCEED			
12.7	2100HB2100H31	0052397 - PONGOLA TO PIETERMARITZBURG					
	BLOODRIVER, D N3, PROCEED T	UNDEE, JOIN R68 AND PROCEED TO N11, TURN LEF	T INTO FIRST F	TURN LEFT INTO R33, TO PAULPIETTERSBURG, VRYHEID, 10BOTS AND PROCEED, TURN RIGHT INTO R74, TURN LEFT INTO GREYTOWN ROAD, TURN RIGHT TO THE FIRST ROBOTS INTO			
12.8	2207WK2100HB0	00052389 - NCONTSHANE TO PONGOLA.					
	RIGHT INTO POI	NGOLA TAXI RANK AND RETURN.	O ONVERWACH	HT ROAD, AND TURN RIGHT PROCEED TO NAUDE STREET; TURN			
12.9	2100HB11008Z10	0052399 - PONGOLA TO JOHANNESBURG					
	LEANDRA, DEVO		11, TURN LEFT I	MELO, JOIN N17,PROCEED TO BETHAL, TRICHARDT, KINROSS, NTO RISSIK STREET , TURN RIGHT INTO DEVILARS STREET AND			
12.10	2100HB21004R1	0052395 - PONGOLA TO DURBAN					
	THE N2 AT MOU		TURN RIGHT AT	CEED TO HLUHLUWE , MTUBATUBA, EMPANGENI ON N2, LEAVING THE FIRST INTERSECTION TO ARGYLE ROAD, TURN RIGHT AT THE RANK AND RETURN.			
12.11	2100HB2100HB0	0052398 - PONGOLA TO PIET RETIEF.					
	FROM PONGOL	A TAXI RANK, TURN RIGHT INTO N2, PROCEED TO P	IET RETIEF, TUP	RN LEFT INTO PIET RETIEF TAXI RANK AND RETURN.			
12.12	FROM PONGOLA KWALUBISI PICH ITSHELEJUBA P PASSENGERS, (PASSENGERS, F	K UP AND DROP PASSENGERS, PROCEED WITH N2 ICK UP AND DROP PASSENGERS CONTINUE WITH N CONTINUE WITH D1867 TO KHIPHUNYAWO PICK UP	TO MÁDANYINI F TO GODLWAYO 12, LEAVE N2 AN AND DROP PAS RANK DROP AN	PICK UP AND DROP PASSENGERS, PROCEED WITH N2 TO PICK UP AND DROP PASSENGERS, PROCEED WITH N2 TO D TURN LEFT TO D1867 TO BELGRADE PICK UP AND DROP SENGERS, LEAVE D1867 AND TURN LEFT TO D1869 PICK AND DROP ND PICK PASSENGERS RETURN TO PONGOLA USING THE SAME			

	transport Department: Transport Province of KwaZulu-Natal		GAZETTE LGKZNG34-2023-NOV REGION: ALL	
1)	Application Number: APP0163924	2)	Gazette Number: LGKZNG34-2023-NOV	
3)	Applicant: SM NDWANDWE ID NO. 7407015557085 Association: ESIKHAWINI TAXI ASSOCIATION	4)	Applicant Address: PO BOX 1636 ESIKHAWINI 3887	
5)	Existing Licence Holder: NOT APPLICABLE ID NO. NOT APPLICABLE	6)	Existing Licence Holder Address: NOT APPLICABLE	
7)	Type of application: NEW OPERATING LICENCE	8)	Operating Licence Number: LGKZN0703000639	
9)	Vehicle Type: MINIBUS	10)	1 X 15 (SEATED) + 0 (STANDING)	
11)	Region: KING CETSHWAYO			
12.1	2207YW2207W300050655 - ESIKHAWINI (MPEMBENI) TO RICHARDS BA	Y		
	DEPART ESIKHAWINI TAXI RANK, TURN RIGHT INTO MTHOMBONI ROAD, CARRY STRAIGHT ACROSS MDLEBE MPUMA ROBOTS ALONG D887 TO MPEMBENI (LEXON TEA ROOM), TURN BACK ALONG D887, STRAIGHT DOWN THE B10 (P106), PAST MADLANKALA, TURN RIGHT INTO R34 (JOHN ROSS PARKWAY), TURN LEFT INTO WEST CENTRAL ARTERIAL, CARRY STRAIGHT TO BULLION BOULEVARD, THEN LEFT INTO TAXI CITY RANK RICHARDSBAY, ALONG THE SAME ROUTE.			
12.2	2207YW2207W300050647 - ESIKHAWINI TO RICHARDSBAY			
	DEPART ESIKHAWINI TAXI RANK, TURN LEFT INTO MTHOMBONI ROAD DOWN THE B10 (P106), PAST MADLANKALA, TURN RIGHT INTO R34 (JK INTO BULLION BOULEVARD, THEN TURN LEFT INTO TAXI CITY RANK F	OHN ROSS PA	RKWAY), TURN LEFT WEST CENTRAL ARTERÍAL CARRY STRAIGHT	
12.3	2207YW2207XJ00050654 - ESIKHAWINI TO EMPANGENI LOT 63			
	DEPART ESIKHAWINI RANK, TURN LEFT INTO MTHOMBONI ROAD, STE PARKWAY), STRAIGHT INTO MAIN ROAD, OFF LOADING AT SPEEDY, T TOTAL GARAGE, TURN RIGHT INTO MAXWELL STREET, THEN LEFT IN	URN LEFT INT	O PRESIDENT SWART AVENUE, OFF LOADING AT CENTRAL PARK,	
12.4	2207YW2207W300050648 - ESIKHAWINI TO RICHARDS BAY VIA ALTON 2. DEPART ESIKHAWINI RANK, LEFT INTO MTHOMBONI ROAD, RIGHT INTO MDLEBE MPUMA (EAST), INTO MELONI (P106), CARRY ON STRAIGHT DOWN THE B10 (P106), PAST MADLANKALA, TURN RIGHT INTO R34 (JOHN ROSS PARKWAY), TURN RIGHT INTO ALUMINA ALLEE, 100 METRES AWAY FROM THE ROAD, OFF LOADING AT BUS STOP (MARINGINI), RETURN. STRAIGHT ACROSS ALUMINA ALLEE, OFF LOADING AT AMALGAMATED, ENGINE GARAGE, IKHWEZI DEPORT BELL, SHELL GARAGE, ZCBF, DOLLAR DRIVE, TURN RIGHT AND LEFT INTO BULLION BOULEVARD AND TURN LEFT INTO TAXI RANK RICHARDSBAY, AND RETURN ALONG THE SAME			
12.5	ROUTE. 2207YW2207XJ00050650 - ESIKHAWINI TO EMPANGENI RAIL			
	DEPART ESIKHAWINI RANK, TURN LEFT INTO MTHOMBONI ROAD, CARRY STRAIGHT INTO D1567, TURN RIGHT INTO N2 (FREEWAY), TURN LEFT INTO R34 (JOHN ROSS PARKWAY), STRAIGHT INTO TANNER ROAD, OFF LOADING AT KENTUCKY, POST OFFICE, EMRICMOTORS AND TURN LEFT INTO B RANK, OFF LOADING THEN TURN INTO MAIN ROAD, TURN LEFT AND RIGHT GRANTHAM HIGHWAY, BACK INTO R34, TURN RIGHT INTO MAXWELL STREET, THEN LEFT INTO LOT 63 TAXI RANK, TURN RIGHT INTO N2 (NGOYA X ROADS) STRAIGHT TO EMPANGIN CIRCLE, LEFT INTO LOT 63. TAXI RANK EMPANGENI AND RETURN ALONG THE SAME ROAD, TURN LEFT INTO R34, RIGHT INTO MAXWELL STREET. LEFT INTO LOT 63. TAXI RANK EMPANGENI AND RETURN ALONG THE SAME ROUTE.			
12.6	2207YW2207XJ00050657 - ESIKHAWINI (PORT DUNFORD) TO EMPANG	ENI		
	DEPART ESIKHAWINI RANK TO PORT DUNFORD, ALONG D537 TO KWAMOLI TEA ROOM AND TURN BACK ALONG D537, TURN LEFT INTO D1597, STRAIGHT TO MASONGO X ROADS, TURN LEFT INTO MDLEBE MPUMA, RIGHT INTO MELONI (P106), CARRY STRAIGHT DOWNTHE B10 (P106), PAST MADLANKAL, TURN LEFT INTO R34 (JOHN ROSS PARKWAY), TURN LEFT INTO TANNER ROAD, OFFLOADING AT KENTUCKY, POST OFFICE, EMRIC MOTORS, LEFT INTO B-RANK, BACK INTO MAIN ROAD, LEFT AND RIGHT INTO GRANTAM HIGHWAY, TURN RIGHT INTO MAXWELL STREET, THEN LEFT INTO LOT 63 TAXI RANK EMPANGNI, AND RETURN ALONG THE SAME ROUTE.			
12.7	2207YW21004R10050659 - ESIKHAWINI TO DURBAN			
	DEPART ESIKHAWINI RANK, CARRY STRAIGHT INTO D1567, TURN LEF ROAD, TURN LEFT INTO UMGENI ROAD, TURN RIGHT INTO LEOPOLD STREET, OFF LOADING AT BEREA NEW MARKET DURBAN, RETURN A	STREET, OFF	LOADING AT DURBAN STATION, CARRY STRAIGHT TO MARKET	

		transport		GAZETTE
2		Department:		LGKZNG34-2023-NOV
4		Transport Province of KwaZulu-Natal		REGION: ALL
1)	Application Nun	nber: APP0163923	2)	Gazette Number: LGKZNG34-2023-NOV
3)	Applicant: SM N ID NO. 74070155 Association: ES		4)	Applicant Address: PO BOX 1636 ESIKHAWINI 3887
5)	Existing Licence ID NO. NOT APP	Holder: NOT APPLICABLE	6)	Existing Licence Holder Address: NOT APPLICABLE
7)	Type of applicat	ion: NEW OPERATING LICENCE	8)	Operating Licence Number: LGKZN0703001193
9)	Vehicle Type: M	INIBUS	10)	1 X 15 (SEATED) + 0 (STANDING)
11)	Region: KING C	ETSHWAYO	,	
, 12.1	2207YW220B8L0	0179114 - ESIKHAWINI TO KWADLANGEZWA.		
	FROM ESIKHAWINI AND THEREAFTER TURNING INTO MTHOMBONI ROAD ACROSS THE ROBOTS AND CARRYING STRAIGHT D1567 AND STRAIGHT ACROSS P2 (NGOYE ROAD) AND STRAIGHT INTO D361 AND THERE AFTER TURNING RIGHT TO UNGOYE UNIVERSITY, KWADLANGEZWA TAXI RANK (POST OFFICE) PICKING UP PASSENGERS AT KWADLANGEZWA TAXI RANK AND RETURN ALONG THE SAME ROUTE IN RESPECT OF ETA AND THE ROUTE DEPARTING KWADLANGEZWA TAXI RANK TO POST OFFICE, MFUNDO STREET, PICK UP AND DROP OFF PASSENGERS, STRAIGHT TO CROSS ROAD R102 TO ESIKHAWINI TAXI RANK SITUATED AT MTHOMBENI ROAD DROP OFF AND PICK UP, PASSENGERS AT ESIKHAWINI TAXI RANK AND RETURN ALONG THE SAME ROUTE IN RESPECT OF KTA, THE RETURN ROUTE FOR KTA SHALL EXACTLY BE SIMILAR AS THAT OF ETA BY DEFINITION.			
12.2	2 2207YW2207W300050655 - ESIKHAWINI (MPEMBENI) TO RICHARDS BAY			
	DEPART ESIKHAWINI TAXI RANK, TURN RIGHT INTO MTHOMBONI ROAD, CARRY STRAIGHT ACROSS MDLEBE MPUMA ROBOTS ALONG D887 TO MPEMBENI (LEXON TEA ROOM), TURN BACK ALONG D887, STRAIGHT DOWN THE B10 (P106), PAST MADLANKALA, TURN RIGHT INTO R34 (JOHN ROSS PARKWAY), TURN LEFT INTO WEST CENTRAL ARTERIAL, CARRY STRAIGHT TO BULLION BOULEVARD, THEN LEFT INTO TAXI CITY RANK RICHARDSBAY, ALONG THE SAME ROUTE.			
12.3	DEPART ESIKHA DOWN THE B10		(JOHN ROSS PAR	MDLEBE MPUMA (EAST), INTO MELONI (P106). CARRY STRAIGHT RKWAY), TURN LEFT WEST CENTRAL ARTERIAL CARRY STRAIGHT , RETURN ALONG THE SAME ROUTE.
12.4	2207YW2207XJ0	0050654 - ESIKHAWINI TO EMPANGENI LOT 63		
	PARKWAY), STR	AIGHT INTO MAIN ROAD, OFF LOADING AT SPEED	Y. TURN LEFT INT	11567, TURN RIGHT INTO N2, LEFT INTO R34 (JOHN ROSS O PRESIDENT SWART AVENUE, OFF LOADING AT CENTRAL PARK, (I RANK EMPANGENI AND RETURN ALONG THE SAME ROUTE.
12.5	2207YW2207W30	00050648 - ESIKHAWINI TO RICHARDS BAY VIA ALT	ON	
	THE B10 (P106), THE ROAD, OFF RETURN. STRAI	PAST MADLANKALA, TURN RIGHT INTO R34 (JOHN LOADING AT BUS STOP (MARINGINI), GHT ACROSS ALUMINA ALLEE, OFF LOADING AT AI	ROSS PARKWAY	MPUMA (EAST), INTO MELONI (P106), CARRY ON STRAIGHT DOWN), TURN RIGHT INTO ALUMINA ALLEE, 100 METRES AWAY FROM NGINE GARAGE, IKHWEZI DEPORT BELL, SHELL GARAGE, ZCBF, INTO TAXI RANK RICHARDSBAY, AND RETURN ALONG THE SAME
12.6	2207YW2207XJ0	0050650 - ESIKHAWINI TO EMPANGENI RAIL		
	R34 (JOHN ROS RANK, OFF LOAI STREET, THEN L TO EMPANGNI C	S PARKWAY), STRAIGHT INTO TANNER ROAD, OFF DING THEN TURN INTO MAIN ROAD, TURN LEFT AN .EFT INTO LOT 63 TAXI RANK, TURN RIGHT INTO N	LOADING AT KEN ID RIGHT GRANTH 2 (NGOYA X ROAE TO B-RANK, TURN	RIGHT INTO TANNER ROAD, TURN LEFT INTO R34, RIGHT INTO
12.7	2207YW2207XJ0	0050657 - ESIKHAWINI (PORT DUNFORD) TO EMPA	NGENI	
	STRAIGHT TO M MADLANKAL, TU MOTORS, LEFT	ASONGO X ROADS, TURN LEFT INTO MDLEBE MPL RN LEFT INTO R34 (JOHN ROSS PARKWAY), TURN	JMA, RIGHT INTO LEFT INTO TANN IGHT INTO GRAN	OM AND TURN BACK ALONG D537, TURN LEFT INTO D1597, MELONI (P106), CARRY STRAIGHT DOWNTHE B10 (P106), PAST ER ROAD, OFFLOADING AT KENTUCKY, POST OFFICE, EMRIC TAM HIGHWAY, TURN RIGHT INTO MAXWELL STREET, THEN LEFT
12.8	2207YW21004R1	0050659 - ESIKHAWINI TO DURBAN		
	ROAD, TURN LE		LD STREET, OFF L	EEWAY, CARRY ON STRAIGHT AND TURN RIGHT INTO ARGYLE .OADING AT DURBAN STATION, CARRY STRAIGHT TO MARKET //E ROUTE.

		transport		GAZETTE
9		Department:		LGKZNG34-2023-NOV
4	REPORTED IN THE REPORT	Transport Province of KwaZulu-Natal		REGION: ALL
1)	Application Nur	nber: APP0162455	2)	Gazette Number: LGKZNG34-2023-NOV
3)	Applicant: SS M ID NO. 85042959 Association: ES		4)	Applicant Address: PO BOX 805 ESIKHAWINI 3887
5)	Existing Licenc ID NO. 3205265	e Holder: TE MBATHA 154080	6)	Existing Licence Holder Address: PO BOX 805 ESIKHAWINI 3887
7)	Type of application	tion: DECEASED TRANSFER AND NEW OPERATING	8)	Operating Licence Number: 1366000
9)	Vehicle Type: N		10)	1 X 9 (SEATED) + 0 (STANDING)
11)	Region: KING C			
12.1	2207YW2207W3	00050647 - ESIKHAWINI TO RICHARDSBAY		
	DOWN THE B10	AWINI TAXI RANK, TURN LEFT INTO MTHOMBONI ROAD, RIGH (P106), PAST MADLANKALA, TURN RIGHT INTO R34 (JOHN R 30ULEVARD, THEN TURN LEFT INTO TAXI CITY RANK RICHAI	OSS PA	MDLEBE MPUMA (EAST), INTO MELONI (P106). CARRY STRAIGHT RKWAY), TURN LEFT WEST CENTRAL ARTERIAL CARRY STRAIGHT , RETURN ALONG THE SAME ROUTE.
12.2	2207YW2207W3	00050648 - ESIKHAWINI TO RICHARDS BAY VIA ALTON		
	THE B10 (P106), THE ROAD, OFF RETURN, STRAI	PAST MADLANKALA, TURN RIGHT INTO R34 (JOHN ROSS PA I LOADING AT BUS STOP (MARINGINI), GHT ACROSS ALUMINA ALLEE, OFF LOADING AT AMALGAM/	ARKWAY	MPUMA (EAST), INTO MELONI (P106), CARRY ON STRAIGHT DOWN), TURN RIGHT INTO ALUMINA ALLEE, 100 METRES AWAY FROM NGINE GARAGE, IKHWEZI DEPORT BELL, SHELL GARAGE, ZCBF, I INTO TAXI RANK RICHARDSBAY, AND RETURN ALONG THE SAME
12.3	2207YW2207W3	00050655 - ESIKHAWINI (MPEMBENI) TO RICHARDS BAY		
	MPEMBENI (LEX PARKWAY), TUF	AWINI TAXI RANK, TURN RIGHT INTO MTHOMBONI ROAD, CA CON TEA ROOM), TURN BACK ALONG D887, STRAIGHT DOWN RN LEFT INTO WEST CENTRAL ARTERIAL, CARRY STRAIGHT ALONG THE SAME ROUTE.	I THE B	0 (P106), PAST MADLANKALA, TURN RIGHT INTO R34 (JOHN ROSS
12.4	2207YW2207XJ0	0050650 - ESIKHAWINI TO EMPANGENI RAIL		
	R34 (JOHN ROS RANK, OFF LOA STREET, THEN TO EMPANGNI (S PARKWAY), STRAIGHT INTO TANNER ROAD, OFF LOADING DING THEN TURN INTO MAIN ROAD, TURN LEFT AND RIGHT LEFT INTO LOT 63 TAXI RANK. TURN RIGHT INTO N2 (NGOYA	AT KEN GRANT X ROAI K, TURN	RIGHT INTO TANNER ROAD, TURN LEFT INTO R34, RIGHT INTO
12.5	2207YW2207XJ0	00050654 - ESIKHAWINI TO EMPANGENI LOT 63		
	PARKWAY), STR	AWINI RANK, TURN LEFT INTO MTHOMBONI ROAD, STRAIGH RAIGHT INTO MAIN ROAD, OFF LOADING AT SPEEDY, TURN L 5, TURN RIGHT INTO MAXWELL STREET, THEN LEFT INTO LO	EFT INT	01567, TURN RIGHT INTO N2, LEFT INTO R34 (JOHN ROSS O PRESIDENT SWART AVENUE, OFF LOADING AT CENTRAL PARK, KI RANK EMPANGENI AND RETURN ALONG THE SAME ROUTE.
12.6	2207YW2207XJ0	00050657 - ESIKHAWINI (PORT DUNFORD) TO EMPANGENI		
	DEPART ESIKHAWINI RANK TO PORT DUNFORD, ALONG D537 TO KWAMOLI TEA ROOM AND TURN BACK ALONG D537, TURN LEFT INTO D1597, STRAIGHT TO MASONGO X ROADS, TURN LEFT INTO MDLEBE MPUMA, RIGHT INTO MELONI (P106), CARRY STRAIGHT DOWNTHE B10 (P106), PAST MADLANKAL, TURN LEFT INTO R34 (JOHN ROSS PARKWAY), TURN LEFT INTO TANNER ROAD, OFFLOADING AT KENTUCKY, POST OFFICE, EMRIC MOTORS, LEFT INTO B-RANK, BACK INTO MAIN ROAD, LEFT AND RIGHT INTO GRANTAM HIGHWAY, TURN RIGHT INTO MAXWELL STREET, THEN LEFT INTO LOT 63 TAXI RANK EMPANGNI, AND RETURN ALONG THE SAME ROUTE.			
12.7	2207YW220B8L0	00179114 - ESIKHAWINI TO KWADLANGEZWA.		
	FROM ESIKHAWINI AND THEREAFTER TURNING INTO MTHOMBONI ROAD ACROSS THE ROBOTS AND CARRYING STRAIGHT D1567 AND STRAIGHT ACROSS P2 (NGOYE ROAD) AND STRAIGHT INTO D361 AND THERE AFTER TURNING RIGHT TO UNGOYE UNIVERSITY, KWADLANGEZWA TAXI RANK (POST OFFICE) PICKING UP PASSENGERS AT KWADLANGEZWA TAXI RANK AND RETURN ALONG THE SAME ROUTE IN RESPECT OF ETA AND THE ROUTE DEPARTING KWADLANGEZWA TAXI RANK TO POST OFFICE, MFUNDO STREET,PICK UP AND DROP OFF PASSENGERS, STRAIGHT TO CROSS ROAD R102 TO ESIKHAWINI TAXI RANK SITUATED AT MTHOMBENI ROAD DROP OFF AND PICK UP, PASSENGERS AT ESIKHAWINI TAXI RANK AND RETURN ALONG THE SAME ROUTE IN RESPECT OF KTA, THE RETURN ROUTE FOR KTA SHALL EXACTLY BE SIMILAR AS THAT OF ETA BYD DEFINITION.			

		transport Department: Transport Province of KwaZulu-Natal		GAZETTE LGKZNG34-2023-NOV REGION: ALL
1)	Application Nun	nber: APP0162417	2)	Gazette Number: LGKZNG34-2023-NOV
3)	Applicant: B MA ID NO. 52090903 Association: LIN		4)	Applicant Address: 25 PLUMSTEAD CRESCENT RESERVOIR HILLS 4091
5)	Existing Licence ID NO. NOT APF	e Holder: NOT APPLICABLE PLICABLE	6)	Existing Licence Holder Address: NOT APPLICABLE
7)	Type of applicat	ion: NEW OPERATING LICENCE	8)	Operating Licence Number: LGKZN1403000248
9)	Vehicle Type: M	INIBUS	10)	1 X 15 (SEATED) + 0 (STANDING)
11)	Region: GREAT	ER NORTH		
12.1	 2206MK21004R00049185 - LINDELANI TO DURBAN METRO N.B. ALL THE ROUTES BELOW (ROUTES 1-7) ORIGINATE FROM THE ABOVE ROUTES. A, B OR C. FORWARD ROUTE 1A INANDA ROAD (M21), INTO INANDA HIGHWAY, BACK INTO INANDA ROAD (M21) INTO SEA COW LAKE ROAD, RIGHT INTO NORTH COAST ROAD, INTO UMGENI ROAD, INTO SOLDIERS WAY, RIGHT INTO SOLDIERS WAY, RIGHT INTO SOLDIERS WAY TAXI RANK, OR ALONG FIELD STREET, LEFT INTO LEOPOLD STREET. RIGHT INTO WARWICK AVENUE. LEFT INTO ETAA LANE PROCEEDING TO WARWICK AVENUE/CANONGATE ROAD TAXI RANK. 			
12.2	2 21004R21004R00049190 - DURBAN METRO TO DURBAN METRO ALTERNATIVELY FROM SOLDIERS WAY TAXI RANK, RIGHT INTO FIELD STREET, LEFT INTO LEOPOLD STREET, ALONG LEOPOLD STREET, INTO CANNONGATE ROAD, INTO THE N3, WESTBOUND, ALONG THE N3, INTO THE ON- RAMP TO THE N2, ALONG THE N2, LEFT INTO INANDA ROAD OFF RAMP, LEFT INTO INANDA ROAD (M21), INTO INANDA HIGHWAY AND CONTINUE AS PER ANY OF THE ABOVE ROUTES.			
12.3	INANDA ROAD (I UMGENI ROAD(I INTO STANGER PROCEED TO SO	R102), LEFT INTO ARGYLE ROAD, RIGHT INTO BRIC STREET, LEFT INTO ORDNANCE ROAD, LEFT INTO	CKHILL ROAD, INT SOLDIERS WAY,	D SEA COW LAKE ROAD, RIGHT INTO NORTH COAST ROAD, INTO O POINT, INTO POINT ROAD, RIGHT INTO BAY TERRACE, RIGHT RIGHT INTO QUEEN STREET, RIGHT INTO FIELD STREET, AND INTO WARWICK AVENUE, LEFT INTO ETNA LANE AND PROCEED TO

		transport		
2 Me		transport		GAZETTE
		Transport		LGKZNG34-2023-NOV
	ANALY SALE	Province of KwaZulu-Nata	I	REGION: ALL
12.4	2206MK21004R0 FORWARD ROU	0049182 - LINDELANI TO DURBAN TE A		
	INTO STREET N NO.106583, RIGI	O.106604), RÌGHT INTO STREET NO.106 HT INTO INGCEBO DRIVE, LEFT INTO N	DAD, ALONG NEW ROAD, LEFT INTO VXAMU AVEN 5487, ALONG STREET NO. 106487, TURN RIGHT INT EWLANDS EXPRESS WAY, RIGHT INTO KHANGEL HILL DRIVE, LEFT INTO HILLDALE DRIVE, RIGHT IN	O STREET NO.106585, INTO STREET A STREET, ALONG KHANGELA STREET, RIGHT
	INTO AN UNNAM RETURN ALONG TURN RIGHT IN	IED ROAD TO THE QUARRY, ALONG TI THE SAME ROUTE TO NEWLANDS EX FO NEWLANDS EXPRESS WAY, LEFT IN	ANI ON NEW ROAD, ALONG NEW ROAD, LEFT INT(HIS ROAD PASSING THE ROAD TO EMOLWENI CEN PRESS WAY, TURN RIGHT INTO NEWLANDS EXPR HTO KHANGELA STREET, ALONG KHANGELA STR RIVE, RIGHT INTO BRIADALE DRIVE, RIGHT INTO I	IETERY, CONTINUE UNTIL THE QUARRY AND RESS WAY, TURN RIGHT INTO DUKUZA ROAD, EET, RIGHT INTO NEWLANDS EXPRESS WAY,
	STREET, INTO V 106583, RIGHT II INTO NEWLAND ROAD (21).	XAMU AVENUE, RIGHT INTO STREET I NTO INGCEBO DRIVE, LEFT INTO NEW S EXPRESS WAY, LEFT INTO CASTLEF	N DUKUZA STREET LINDELANI NEAR NEWLANDS E NO 106487, ALONG STREET NO 106487, TURN RIGH LANDS EXPRESS WAY, RIGHT INTO KHANGELA S IILL DRIVE, LEFT INTO HILLDALE DRIVE, RIGHT IN	IT INTO STREET NO 106585, INTO STREET NO IREET, ALONG KHANGELA STREET, RIGHT
		JTES BELOW ORIGINATE FROM THE A	BOVE STARTING POINTS.	
	UMGENI ROAD	ROUTE M21), INTO INANDA HIGHWAY, BACK IN	ITO INANDA ROAD (M21), INTO SEA COWALAKE RO K, OR FIELD STREET, LEFT INTO LEOPOLD STREE ONGATE ROAD TAXI RANK.	
	(M19), ALONG M EASTBOUND, AL	M21), INTO INANDA HIGHWAY, BACK IN 19, RIGHT INTO ALPINE ROAD (M10), IN LONG THE N3, INTO COMMERCIAL RAC	ITO INANDA ROAD (M21), RIGHT INTO AN ON RAME NTO BRICKFIELD ROAD, RIGHT INTO RANDLES RO), LEFT INTO FIELD STREET, AND PROCEED TO S ARWICK AVENUE, LEFT INTO ETNA AND PROCEE	AD, LEFT INTO AN ON RAMP TO THE N3, DLDIERS WAY TAXI RANK, OR ALONG FIELD
	OFF-RAMP, ALO INTO LEOPOLD RANK.	21), INTO INANDA HIGHWAY, BACK INT NG THE N3, INTO COMMERCIAL ROAD STREET, RIGHT INTO WARWICK AVEN	O INANDA ROAD (M21), RIGHT INTO THE ON RAMP , LEFT INTO FIELD STREET AND PROCEED TO SOL UE, LEFT INTO ETNA LANE AND PROCEED TO WAR FE FROM THE ADDITE DOUBTED A D OD O	DIERS WAY, OR ALONG FIELD STREET, LEFT
	FORWARD ROU		FE FROM THE ABOVE ROUTES. A, B OR C.	
	INANDA ROAD (I UMGENI ROAD, LEOPOLD STRE OR C.	M21), INTO INANDA HIGHWAY, BACK IN INTO SOLDIERS WAY, RIGHT INTO FIE ET, RIGHT INTO WARWICK AVENUE, LI	ITO INANDA ROAD (M21) INTO SEA COW LAKE ROA LD STREET AND PROCEED TO SOLDIERS WAY TA EFT INTO ETNA LANE PROCEEDING TO WARWICK	XI RANK, OR ALONG FIELD STREET, LEFT INTO
	(M19), ALONG M EASTBOUND, AL	M21) INTO INANDA HIGHWAY, BACK IN 19, RIGHT INTO ALPINE ROAD (M10), I LONG THE N5, INTO COMMERCIAL ROA VTO LEOPOLD STREET, RIGHT INTO V K.	TO INANDA ROAD (M21), RIGHT INTO AN ON-RAMP NTO BRICKFIELAD ROAD, RIGHT INTO RANDLES R ND, LEFT INTO FIELD STREET AND PROCEED TO S VARWICK AVENUE, LEFT INTO ETNA LANE PROCEI	OAD, LEFT INTO AN ON-RAMPT O THE N3, SOLDIERS WAY TAXI RANK, OR ALONG FIELD
	INANDA ROAD (I N3 OFF-RAMP, A	M21) INTO INANDA HIGHWAY, BACK IN ALONG THE N3, INTO COMMERCIAL RC	TO INANDA ROAD (M21), RIGHT INTO AN ON-RAMP DAD, LEFT INTO FIELD STREET AND PROCEED TO 3 AVENUE, LEFT INTO ETNA LANE AND PROCEED TO	SOLDIERS WAY, OR. ALONG FIELD STREET,
12.5	2206MK2206RK0	00049180 - LINDELANI TO PINETOWN.		
	ROAD (M19), AL ESCOM ROAD, F	ONG M19,, TURN RIGHT INTO BLAIR AT	BACK INTO INANDA ROAD (M21), RIGHT INTO THE 'HOLL ROAD (M32), INTO SHEPSTONE ROAD (M32) T INTO OLD MAIN ROAD, LEFT INTO CROMPTON R	, OR LEFT INTO CHELSEA AVENUE. LEFT INTO
	INTO MALCOLM	ABOVE ROUTES, INTO OLD MAIN ROA ROAD, RIGHT INTO CIRCUIT ROAD, IN AD, TO THE END POINT ON ALEXANDE	D, INTO RICHMOND ROAD, RIGHT INTO ALEXANDE TO KYALAMI ROAD, RIGHT INTO HILLCLIMB ROAD, ER ROAD DIRECT AND RETURN.	R ROAD, LEFT INTO ALBERT STREET, RIGHT LEFT INTO TRAFFORD ROAD, RIGHT INTO
12.6		00049195 - DURBAN CBD TO LINDELAN		
		LAKE ROAD, INTO INANDA ROAD (21),	STREET, INTO ALBERT STREET, INTO UMGENI RO, ALONG INANDA ROAD, INTO INANDA HIGHWAY AN	

		transport		GAZETTE
235		Department:		
1		Transport		LGKZNG34-2023-NOV
	ANNUAL SALES	Province of KwaZulu-Natal		REGION: ALL
12.7	2206MK21004R0	0049178 - LINDELANI TO DURBAN.		
	1.1 FROM AN IN	FORMAL RANK (KWANDLANZI), LINDEL	ANI ON NEW ROAD, ALONG NEW ROAD, LEFT INT	O VXAMU AVENUE, OR, (RIGHT INTO DUKUZA
	STREET NO.106	583, RIGHT INTO INGCEBO DRIVE, LEF INTO NEWLANDS EXPRESS WAY, LEFT	STREET NO.106487, ALONG STREET NO.106487, T F INTO NEWLANDS EXPRESS WAY, RIGHT INTO K F INTO CASTLEHILL DRIVE, LEFT INTO HILLDALE I	HANGELA STREET, ALONG KHANGELA
	INTO AN UNNAM RETURN ALONG TURN RIGHT IN	IED ROAD TO THE QUARRY, ALONG TH THE SAME ROUTE TO NEWLANDS EXI TO NEWLANDS EXPRESS WAY, LEFT IN	ANI ON NEW ROAD, ALONG NEW ROAD, LEFT IN IIS ROAD PASSING THE ROAD TO EMOLWENI CEI PRESS WAY, TURN RIGHT INTO NEWLANDS EXP TO KHANGELA STREET, ALONG KHANGELA STRI RIVE, RIGHT INTO BRIARDALE DRIVE, RIGHT INTO	METRY, CONTINUE UNTIL THE QUARRY AND RESS WAY, TURN RIGHT INTO DUKUZA ROAD, EET, RIGHT INTO NEWLANDS EXPRESS WAY,
	VXAMU AVENUE	E, RIGHT INTO STREET NO.106487. ALO DRIVE, LEFT INTO NEWLANDS EXPRES	ET LINDELANI NEAR NEWLANDS EXPRESS WAY (NG STREET NO.106487, TURN RIGHT INTO STREE S WAY, RIGHT INTO KHANGELA STREET, ALONG ITO HILLDALE DRIVE, RIGHT INTO BRIARDALE DF	ET NO.106585, INTO STREET NO.106583, RIGHT KHANGELA STREET, RIGHT INTO NEWLANDS
	N.B. ALL THE R	OUTES BELOW ORIGINATE FROM THE	ABOVE STARTING POINTS.	
	RIGHT INTO NOI TO SOLDIERS W	RTH COAST ROAD, INTO UMGENI ROAD	NAD (M21), INTO INANDA HIGHWAY, BACK INTO IN 0 (R102), INTO SOLDIERS WAY, RIGHT INTO PINE T INTO LEOPOLD STREET, RIGHT INTO WARWICI AD TAXI RANK.	STREET INTO FIELD STREET AND PROCEED
			/, BACK INTO INANDA ROAD (M21), RIGHT INTO A ROAD (M10), INTO BRICKFIELD ROAD, RIGHT INT	
12.8	2206MK2206M10	00049179 - LINDELANI TO POINT		
	INTO UMGENI R STREET, LEFT II SOLDIERS WAY	OAD, LEFT INTO ARGYLE ROAD, RIGHT NTO ORDINANCE ROAD, LEFT INTO SO	ACK INTO INANDA ROAD (M21), INTO SEA COW L/ INTO BRICKHILL ROAD, INTO POINT ROAD, RIGH LDIERS WAY, RIGHT INTO QUEEN STREET, RIGH STREET, RIGHT INTO WARWICK AVENUE, LEFT IN	IT INTO BAY TERRACE, RIGHT INTO STANGER T INTO FIELD STREET, AND PROCEED TO
12.9		0049192 - FORWARD ROUTE PHOENIX TAXI RANK		
	FROM LINDELAN	NI TAXI RANK ON DUKUZA STREET, ALC VE, LEFT INTO NTUZUMA ACCESS ROA	DNG DUKUZA STREET, INTO VXAMU DRIVE, RIGH D, INTO INDUSTRIAL PARK ROAD, LEFT ONTO PH DIRECT AND RETURN ALONG THE SAME ROUTE	OENIX HIGHWAY, RIGHT INTO PARTHENON
12.10	21004R2206MK0	0049186 - DURBAN METRO TO LINDELA	NI	
	7.1. DURBAN TO	LINDELANI FROM CANONGATE ROAD	/ WARWICK AVENUE TAXI RANK.	
	UMGENI ROAD, NEWLANDS WE	INTO NORTH COAST ROAD, LEFT INTO	E, RIGHT INTO ALICE STREET, LEFT INTO ALBER SEA COW LAKE ROAD, INTO INANDA ROAD (M21 RIVE, RIGHT INTO CASTLEHILL DRIVE, LEFT INTO E IN REVERSE DIRECTION.), INTO INANDA HIGHWAY, LEFT INTO
	7.2 ALTERNATIV	/ELY.		
		(M21), LEFT INTO BRIADALE DRIVE, LEF ED TO LINDELANI USING ANY OF ROUT	T INTO HILLDALE DRIVE, RIGHT INTO CASTLEHIL FES 1.1, 1.2 OR 1.3 IN REVERSE.	L DRIVE, RIGHT INTO NEWLANDS EXPRESS
12.11	239J992206MK0	0049187 - WARWICK AVENUE TO LINDE	LANI	
	7.3 FROM CANO	NGATE ROAD / WARWICK AVENUE TAX	(I RANK.	
	INTO LEOPOLD THE OFF-RAMP	STREET, INTO CANONGATE ROAD, INT	E, RIGHT INTO ALICE STREET, RIGHT INTO ALICE O THE WESTERN FREEWAY (N3), INTO THE ON-F ROAD (M21, INTO INANDA HIGHWAY, AND PROCE	RAMP TO THE N2, ALONG THE N2, LEFT INTO
12.12	239J2Q2206MK0	0049188 - SOLDIERS WAY (DURBAN CE	D) TO LINDELANI	
		LAKE ROAD, INTO INANDA ROAD (M21)	STREET, INTO ALBERT STREET, INTO UMGENI RO , ALONG INANDA ROAD, INTO INANDA HIGHWAY /	
	ALTERNATIVEL	Υ.		
	INTO THE N3, W		STREET, LEFT INTO LEOPOLD STREET, ALONG LE ON-RAMP TO THE N2, ALONG THE N2, LEFT INTO S PER ANY OF THE ABOVE ROUTES.	

		transport Department: Transport Province of KwaZulu-Natal		GAZETTE LGKZNG34-2023-NOV REGION: ALL
1)	Application Nun	iber: APP0164553	2)	Gazette Number: LGKZNG34-2023-NOV
3)	Applicant: KP SI ID NO. 66011104 Association: NC	33082	4)	Applicant Address: 18 WOOLRIDGE ROAD ASHLEY PINETOWN 3610
5)	Existing Licence ID NO. NOT APP	• Holder: NOT APPLICABLE LICABLE	6)	Existing Licence Holder Address: NOT APPLICABLE
7)	Type of applicat	ion: NEW OPERATING LICENCE	8)	Operating Licence Number: NOTAVAILABLE
9)	Vehicle Type: O	THER	10)	1 X 0 (SEATED)
11)	Region: ETHEK	VENI AND ILEMBE		
12.1	2.1 KZPRERC2946529 - SCHOLARS AND THEIR PERSONAL EFFECTS: HOUSE NO.18 WOOLRIDGE ROAD TO KLOOF HIGH SCHOOL FROM MY HOUSE NO.18 WOOLRIDGE ROAD IN ASHLEY TO HOUSE NO.44 HOLZNER ROAD ON L-HOLZNER ROAD AND CARRY ON ADD TURN LEFT ONTO FREY ROAD TURN RIGHT ONTO BRYANT STREET TO HOUSE NO.7 ON BRYANT STREET TO PICK UP ONE CHILD AND CARRY ON AND TURN LEFT ONTO FREY ROAD TO HOUSE NO.8 ON FREY ROAD TO PICK UP ONE CHILD AND CARRY ON AND TURN LEFT TO LAMES HERBERT TO A COMPLEX CALLED HIGHGROOVE NO.38 AND PICK UP TWO CHILDREN AND CARRY ON AND TURN RIGHT TO HLONGWA ROAD HOUSE NO.36 ON HLONGWA ROAD TO PIC UP ONE CHILD AND TURN BACK AND CARRY ON AND TURN LEFT ONTO HAMPSHIRE PLACE TO HOUSE NO.36 ON HLONGWA ROAD TO PIC UP ONE CHILD AND TURN BACK AND CARRY ON AND TURN LEFT ONTO HAMPSHIRE PLACE TO HOUSE NO.10 ON HAMPSHIRE PLACE TO PICK UP ONE CHILD AND CARRY ON DOWN THE ROAD UNTIL I TURN LEFT ONTO HAMPSHIRE PLACE TO PICK UP ONE CHILD AND DRIVE A SHORT DISTANCE ON THE SAME ROAD TO PICK UP ONE CHILD ON HOUSE NO.7 ON LESTER ROAD AND CARRY ON AND TURN RIGHT ONTO CAVERSHAM ROAD AND CARRY ON AND TURN LEFT ONTO THE M13 HIGHWAY AND CARRY ON UNTIL I TAKE THE FIRST OFF RAMP INTO KLOOF AND TURN RIGHT ONTO THE BRIDGE AND TAKE A RIGHT ON THE TRAFFIC CIRCLE AND CARRY ON UNTIL I TAKE THE FIRST OFF RAMP INTO KLOOF AND TURN RIGHT ONTO THE BRIDGE AND TAKE A RIGHT ON THE TRAFFIC CIRCLE AND CARRY ON DOWN THE ROAD AND TURN LEFT ONTO MOLWENI DRIVE AND DRIVE DOWN UNTIL I REACH KLOOF HIGH SCHOOL AND DROP OFF ALL 9 CHILDREN.			

		transport Department: Transport Province of KwaZulu-Natal		GAZETTE LGKZNG34-2023-NOV REGION: ALL
1)	Application Num	iber: APP0164492	2)	Gazette Number: LGKZNG34-2023-NOV
3)	Applicant: NC M ID NO. 78050808 Association: KW		4)	Applicant Address: 5545 LAMULA RD KWA-NDENGEZI 3607
5)	Existing Licence ID NO. 71091056	e Holder: MA MKHIZE 50081	6)	Existing Licence Holder Address: 5545 LAMULA RD KWANDENGEZI KWA ZULU NATAL
				3607
7)	Type of applicat	ion: DECEASED TRANSFER	8)	Operating Licence Number: LGKZN1503002510
9)	Vehicle Type: M	NIBUS	10)	1 X 13 (SEATED) + 0 (STANDING)
11)	Region: DURBA	N WEST		
12.1	FROM KWANDER INTO THE M1, PF TURN RIGHT INT KWANDENGEZI ROAD, TURN LEI SHEPSTONE RO	ROCEED INTO AND ALONG RICHMOND ROAD, INTO W O ANDERSON STREET TAXI RANK IN PINETOWN, AND TO NEW GERMANY AND RETURN: FROM KWANDENGI TT INTO THE M1, PROCEED INTO AND ALONG RICHMO	ESTMEAD AND D RETURN TO K EZI TAXI RANK DND ROAD, INT ERSON STREE	RICHMOND ROAD (MR518 WHICH BECOMES MR468), TURN LEFT BACK INTO RICHMOND ROAD, INTO AND ALONG OLD MAIN ROAD, (WANDENGEZI TAXI RANK AND RETURN USING THE SAME ROUTE. IN TOM-TOM ROAD, RIGHT INTO AND ALONG OLD RICHMOND O AND ALONG OLD MAIN ROAD, INTO CROMPTON STREET, INTO T TAXI RANK ALONG CROMPTON STREET, LAUTH ROAD, NDENGEZI TAXI RANK USING THE SAME ROUTE.
12.2	FROM KWANDEI HIGHWAY IN AN WARWICK AVEN NGEZI TAXI RAN 2.2 FROM KWAN LEFT INTO M1, P WESTERN FREE INTO RUSSEL ST	EASTERLY DIRECTION AND PROCEED INTO GRIMSBY UE, INTO ALICE STREET, LEFT INTO LEOPOLD STREE K GENERALLY ALONG THE SAME ROOUTE IN THE OP DENGEZI TAXI RANK IN TOM-TOM ROAD, RIGHT INTO ROCEED INTO AND ALONG RICHMOND ROAD TO THE WAY (EAST) INTO OLD DUTCH ROAD, INTO ALICE STF	Y ROAD, INTO S T AND PROCE POSITE DIREC AND ALONG C ON-RAMP TO REET, INTO SOL TO CANNONGA	MAIN ROAD, INTO THE M1 WHICH BEBOMCES HIGGINSON SOUTH COAST ROAD, INTO M7, INTO UMBILO ROAD, INTO ED TO CANNONGATE TAXI RANK, AND RETURN TO KWANDE- TION. JLD RICHMOND ROAD (MR518 WHICH BECOMES MR468), TURN THE N3, TURN RIGHT ONTO THE N3 AND PROCEED ALONG THE DIERS' WAY, RIGHT INTO QUEEN STREET, INTO PINE STREET, ITE TAXI RANK, AND RETURN TO KWANDE-NGEZI TAXI RANK

		transport Department: Transport Province of KwaZulu-Natal		GAZETTE LGKZNG34-2023-NOV REGION: ALL
1)	Application Num	iber: APP0164398	2)	Gazette Number: LGKZNG34-2023-NOV
3)	Applicant: ZN M ID NO. 59111507 Association: PIE		4)	Applicant Address: 10 COLENBRANDER KWADUKUZA 4450
5)	Existing Licence ID NO. 61011752	e Holder: TR MHLONGO 179082	6)	Existing Licence Holder Address: 56 GRACE STREET FAIRVIEW JOHANNESBURG KWA-ZULU NATAL 2001
7)	Type of applicat LICENCE	ion: DECEASED TRANSFER AND NEW OPERATING	8)	Operating Licence Number: LKNKZN0148926
9)	Vehicle Type: M	INIBUS TAXI	10)	1 X 9-16 (SEATED) + 0 (STANDING)
11)	Region: GREAT	ER NORTH		
12.1	FROM RANK ON	054213 - PIESANG TO KWAMASHU STATION ROAD 108466 (NEW ROAD) LEFT INTO ITHENDELE DRIVE IN AD TO RANK AND RETURN ALONG THE SAME ROUTE.	ΝΤΟ ΝΥΑ	LA ROAD, LEFT INTO SIBISI ROAD, RIGHT BHEJANE ROAD, RIGHT
12.2	 2206LS2206LS00054214 - PIESANG TO DURBAN FROM RANK ROAD 108466 (NEW ROAD) LEFT DALMENY ROAD, LEFT NTUZUMA ACCESS ROAD BECOMING ROAD 102 UMNGENI ROAD, SOLDIERS WAY TO SOLDIERS WAY TAXI RANK, RIGHT INTO FIELD STREET, LEFT INTO LEOPOLD STREET TO CENTENARY ROAD RANK. FROM RANK ROAD 108466 (NEW ROAD), LEFT DALMENY ROAD, LEFT NTUZUMA ACCESS ROAD RIGHT BECOMING R102, M25, RIGHT ALONG N2 TO N2 OFF RAMP WITH INANDA ROAD, LEFT M21 INANDA ROAD THROUGH SPRINGFIELD PARK, RIGHT NORTH COAST ROAD, BECOMING UMNGENI ROAD, RIGHT LEOPOLD STREET WARWICK AVENUE TO CENTENARY ROAD TAXI RANK. (NO PICKING UP OF PASSENGERS ALONG UMNGENI ROAD). FROM RANK ROAD 108466 (NEW ROAD), LEFT DALMENY ROAD LEFT NTUZUMA ACCESS ROAD BECOMING ROAD 102 M25, RIGHT NOAD). FROM RANK ROAD 108466 (NEW ROAD), LEFT DALMENY ROAD LEFT NTUZUMA ACCESS ROAD BECOMING ROAD 102 M25, RIGHT N2 ALONG N2 TO ITS OFF RAMPWITH INANDA ROAD, ILEFT M19, INTO UMNGENI M19 CONNAUGHT BRIDGE, UMNGENI ROAD 102 M25, RIGHT N2 ALONG N2 TO ITS OFF RAMPWITH M21 AND UMNGENI LEFT M19, INTO UMNGENI M19 CONNAUGHT BRIDGE, UMNGENI ROAD 102 M25, RIGHT N2 ALONG N2 TO ITS OFF RAMPWITH M21 AND UMNGENI LEFT M19, INTO UMNGENI M19 CONNAUGHT BRIDGE, UMNGENI WOAD SOLDIERS WAY TAXI RANK, RIGHT INTO FIELD STREET, LEFT INTO LEOPOLD STREET, WARWICK AVENUE TO CENTENARY ROAD TAXI RANK.(NO PICKING UP OF PASSENGERS ALONG UMNGENI ROAD). 			

		transport		GAZETTE
2		Transport Province of KwaZulu-Natal		LGKZNG34-2023-NOV REGION: ALL
1)	Application Nur	nber: APP0164876	2)	Gazette Number: LGKZNG34-2023-NOV
3)	Applicant: PN M ID NO. 83121212	IHLONGO	4)	Applicant Address: 33 EBNY DRIVE DURBAN NORTH 4051
5)	Existing Licenc ID NO. 6102105	e Holder: WM MHLONGO 564080	6)	Existing Licence Holder Address: 33 EBONY DRIVE GLEN ANIL 4051
7)	Type of application	tion: DECEASED TRANSFER	8)	Operating Licence Number: LGKZN1403000450
9)	Vehicle Type: N		10)	1 X 14 (SEATED) + 0 (STANDING)
11)	Region: GREAT	ER NORTH		
12.1	FROM KWAMAS LEFT INTO MUS AREA (MOUNT INTO N2 FREEW OLD DUTCH RO LEFT INTO THE ALICE STREET FREEWAY AND	A ROAD THEN RIGHT INTO MALANDELA ROAD ROYAL) AND RETURN ALONG THE SAME ROU 'AY SOUTH BOUND. AT E.B.CLOETE JUNCTION AD, THEN RIGHT INTO MARKET ROAD AND RIG TAXI RANK NO.253. RETURN ROUTE: FROM R/ AND RIGHT INTO MARKET ROAD AND RIGHT A DRIVE BACKWARDS USING THE SAME FORWA	FUATED NEAR GOAT V AND RIGHT INTO HAY IE, LEFT INTO MALANI I TURN LEFT INTO N3 I BHT AGAIN INTO LEOP ANK NO.253 IN WARWI GAIN INTO LEOPOLD \$	VORLD, TO DURBAN: FROM KWAMASHU HOSTEL TAXI RANK TURN (FIELDS ROAD, WHICH LEADS STRAIGHT INTO THE RESIDENTIAL DELA ROAD, AND JOIN M25 AT N2 FREEWAY BRIDGE TURN RIGHT FREEWAY EASTBOUND, PASS TOLLGATE THEN TURN LEFT INTO 'OLD STREET. TURN RIGHT INTO WARWICK AVENUE AND THEN CK AVENUE TURN LEFT INTO WARWICK AVENUE THEN RIGHT INTO STREET THEN JOIN CONONGATE ROAD AND PROCEED ALONG N3
12.2	2206S921004R00049694 - KWA-MASHU A TO DURBAN METRO FROM THE CORNER OF MALANDELA ROAD AND HUNSLETT ROAD, EASTBOUND M25 ON RAMP THEN PROCEED ALONG M25 PASS THE N2 FREEWAY BRIDGE AND TURN RIGHT AND JOIN N2 FREEWAY AND THEN DRIVE ALONG TOWARDS DURBAN USING AN APPROVED ROUTE OF THE ASSOCIATION OR CONTINUE ALONG NORTH COAST ROAD. TURN LEFT AT UMGENI BRIDGE AND FOLLOW THE DIRECTION TO R102 CITY CENTRE ROUTE AND JOIN UMGENI ROAD. PASS DURBAN STATION STILL TRAVELLING THE SAME ROUTE AND THEN EITHER: (A) PROCEED TO SOLDIERS WAY AND TURN RIGHT AND JOIN QUEEN STREET THEN DRIVE STRAIGHT UNTIL TURNING RIGHT INTO RUSSELL STREET(B) OR TURN RIGHT INTO LEOPOLD STREET DRIVE STRAIGHT UP AND TURN RIGHT INTO WARWICK AVENUE THEN TURN LEFT INTO THE MINIBUS TAXI RANK NO.253 WARWICK AVENUE. RETURN ROUTE:FROM RANK NO.253 WARWICK AVENUE TURN LEFT INTO MARWICK AVENUE THEN RIGHT INTO ALICE STREET, THEN EITHER: (A) DRIVE STRAIGHT AND TURN LEFT INTO ALBERT STREET, THEN RIGHT INTO UMGENI ROAD AND THEN DRIVE BACKWARDS USING THE SAME FORWARD ROUTE:FROM RANK NO.253 WARWICK AVENUE TURN LEFT INTO MARWICK AVENUE THEN RIGHT INTO ALICE STREET, THEN EITHER: (A) DRIVE STRAIGHT AND TURN LEFT INTO MARWER ROAD THEN RIGHT INTO ALICE STREET, THEN EITHER: (A) DRIVE STRAIGHT AND TURN LEFT INTO MARKET ROAD THEN RIGHT INTO LEOPOLD STREET AND JOIN CONONGATE ROAD THEN PROCEED ON TO N3 FREEWAY. AT E.B.CLOETE JUNCTION PROCEED ALONG N2 FREEWAY THEN TURN LEFT INTO M25 AND LEFT AGAIN INTO MALANDELA ROAD THEN DRIVE BACKWARDS TO THE STARTING POINT.			
12.3	2206S92206RK0	0049696 - FROM KWAMASHU HOSTEL TAXI RA	NK TO REDHILL RAILV	VAY STATION VIA BRIARDENE AREA:
	PHOENIX & VEF	ULAM TURN OFF, PROCEED ALONG AND TUR	N RIGHT INTO OLD NC	DELA ROAD THEN RIGHT AGAIN INTO M25 . LEFT INTO INTO R102 NRTH COAST ROAD AND DRIVE STRAIGHT ALONG THE ROAD. TURN AKE AN IMMEDIATE LEFT INTO REDHILL RAILWAY STATION AND
12.4	FROM KWAMAS HIGHWAY. AT N	0053718 - KWAMASHU HOSTEL TAXI RANK TO HU HOSTEL TAXI RANK TURN LEFT INTO MUS. 2 FREEWAY BRIDGE TURN LEFT INTO N2 FREI IN RIGHT INTO SIBAYA CASINO TAXI RANK ANI	A ROAD THEN RIGHT I EWAY NORTHBOUND.	NTO MALANDELA ROAD AND RIGHT INTO M25 KWAMASHU AND PROCEED ALONG N2 FREEWAY, TURN LEFT INTO SIBAYA
12.5	FROM KWAMAS	0053716 - KWAMASHU HOSTEL TO PINETOWI HU HOSTEL TAXI RANK TURN LEFT INTO MUS STRAIGHT INTO THE RESIDENTIAL AREA AND	A ROAD THEN RIGHT I	NTO MALANDELA ROAD AND RIGHT INTO HAYFIELDS ROAD,
	TURN LEFT AT I PROCEED STRA TURN RIGHT IN	NANDA ROAD OFF RAMP, PROCEED STRAIGH NGHT AND TURN LEFT INTO M32 THEN RIGHT	T INTO UMGENI ROAD INTO BLAIR ATHOLL R	EWAY BRIDGE TURN RIGHT INTO N2 FREEWAY SOUTH BOUND. AND TURN RIGHT TOWARDS M19 WESTVILLE NORTH DIRECTION. IOAD. CONTINUE ALONG AND TURN LEFT INTO SHEPSTONE ROAD. D, LEFT INTO MOODIE STREET AND THEN RIGHT INTO HILL STREET
		NG AND TURN LEFT INTO M19 PASS ST JOHN?		T AND LEFT INTO M31 OLD MAIN ROAD THEN LEFT INTO M13. INUE ALONG BACK TO THE STARTING POINT USING THE SAME
12.6	FROM KWAMAS WHICH LEADS S MALANDELA RC PROCEED RIGH ROAD AND JOIN	BTRAIGHT INTO MOUNT ROYAL RESIDENTIAL A DAD, AND JOIN M25 AND AT N2 FREEWAY BRID T AND JOIN N3 FREEWAY WESTBOUND TOWA	A ROAD THEN RIGHT I AREA. AND RETURN AI GE TURN RIGHT INTO .RDS WESTVILLE. TUR AIGHT TO WESTVILLE	NTO MALANDELA ROAD AND RIGHT INTO HAYFIELDS ROAD, LONG HAYFIELDS ROAD BACKWARDS THEN TURN LEFT INTO N2 FREEWAY SOUTH BOUND. AT E.B.CLOETE JUNCTION IN LEFT INTO SPINE ROAD OFF RAMP, PROCEED ALONG SPINE PRISON. RETURN ROUTE:FROM WESTVILLE PRISON DRIVE ORWARD ROUTE TO WESTVILLE PRISON.
12.7	RIGHT AND PRO ROYAL SET DO RAMP ONWARD JUCTION,TURN ROUTE DRIVE A	DEED ALONG HAYFIELDS ROAD WHICH LEAD WN AND PICK UP UP PASSENGERS AND DRIVE S M25 AND DRIVE ALONG SAME ROUTE AT N2 LEFT AND JOIN N3 FREEWAY EASTWARDS,PA	S TO THE RESIDENTIA EBACK ALONG HAYFIE FREEWAY BRIDGE TA SS TOLLGATE AND TU OUTE NO.1 ABOVE.NB	IUSA ROAD AND THEN RIGHT INTO MALANDELA ROAD AND THEN AL AREA TO PICK UP POINTS IN MOUNT ROYAL AND AT MOUNT ELDS ROAD AND TURN LEFT TO MALANDELA ROAD AND JOIN ON AKE RIGHT TURN AND JOIN N2 SOUTH. AT EB CLOETE JRN LEFT INTO RANK NO 253 ALONG WARWICK AVENUE RESERVE I: IN ROUTE NO.4 ABOVE THERE ARE PICK UP POINTS AND DROP

		transport Department: Transport Province of KwaZulu-Natal	GAZETTE LGKZNG34-2023-NOV REGION: ALL
12.8	 KZPRERC2741758 - FORWARD JOURNEY FROM KWAMASHU HOSTEL TO MUSA ROAD RIGHT TO NTOKOZO ROAD, PICK UP PASSENGERS, RIGHT TO JABULA ROAD, PICK UP PASSENGERS RIGHT TO BANTUBANHLE ROAD, PICK UP PASSENGERS, RIGHT TO SIVUMELWANO ROAD, PICK UP PASSENGER INTO XOLANI ROAD, PICK UP PASSENGERS, INTO MUSA ROAD, PICK UP PASSENGERS, RIGHT TO MALANDELA ROAD, PICK UP PASSENGERS, INTO M25, PICK UP PASSENGER OFF-RAMP TO BHEJANE ROAD, RIGHT TO NKUNZANA ROAD, TO BRIDGE CITY TAXI RANK. RETURN JOURNEY FROM BRIDGE CITY TAXI RANK TO NKUNZANA ROAD, LEFT TO BHEJANE, INTO BRIDGE CITY BOULEVARD, RIGHT TO TORVALLE, RIGHT TO MALANDELA ROAD, LEFT TO MUSA ROAD, TO KWAMASHU TAXI RANK. ALTERNATIVE ROUTE FROM KWAMASHU TAXI RANK TO MUSA ROAD, PICK UP PASSENGERS, INTO MALANDELA ROAD, PICK PASSENGERS, RIGHT TO HUNSLETT, PICK PASSENGERS, LEFT TO MARUBI NOGANGA WAY, PICK UP PASSENGERS, LEFT TO NOMASWAZI, PICK UP PASSENGERS, RIGHT TO HEIRESSES, P 		S, LEFT TO SIVUMELWANO ROAD, PICK UP PASSENGER INTO XOLANI ROAD, PICK UP IS, RIGHT TO MALANDELA ROAD, PICK UP PASSENGERS, INTO M25, PICK UP PASSENGERS, OAD, TO BRIDGE CITY TAXI RANK. EFT TO BHEJANE, INTO BRIDGE CITY BOULEVARD, RIGHT TO TORVALLE, RIGHT TO HU TAXI RANK.
12.9	KZPRERC284411 FROM SINAMUV GRAVEL ROAD (ROAD (PICK UP) M25 AND TURN COROBRICK RO RETURN BACK / PASSENGERS), ALTERNATIVE R FROM SINAMUV GRAVEL ROAD (38 - 3.1. SINAMUVA TO KWA-MASHU A TAXI RANK AT KWA-MASHU HOSTEL (PICK UP/ DROP PASSENGERS), LEFT IN DROP PASSENGERS), RETURN ALONG RIGHT INTO NORTH COAST ROAD, RIG AD, LEFT ONTO QUEEN NANDI DRIVE (ALONG QUEEN NANDI DRIVE, TURN RIG RIGHT ONTO AND ALONG NTOKOZO RC OUTE A TAXI RANK AT KWAMASHU HOSTEL T PICK UP/ DROP PASSENGERS), LEFT IN	XI RANK AND RETURN ON THE SAME ROUTE. CNR MUSA/ NTOKOZO ROAD) INTO AND ALONG NTOKOZO ROAD, LEFT INTO UNNAMED TO DUMISANI MAKHAYE ROAD, LEFT INTO LARK ROAD, INTO SWAN ROAD, INTO FLAMINGO SWAN ROAD, LARK ROAD, LEFT INTO DUMISANI MAKHAYE ROAD, RIGHT ONTO M25, ALONG HI INTO PRINCE MHLANGANA ROAD, ALONG PRINCE MHLANGANA ROAD AND JOIN YICK UP/ DROP PASSENGERS), ALONG QUEEN NANDI DRIVE, OPPOSITE (BMW DEALERSHIP) HT INTO DUMISANI MAKHAYE ROAD, LEFT ONTO UNNAMED GRAVEL ROAD (PICK UP/DROP YICK UP/ DROP RASSENGERS), ALONG QUEEN NANDI DRIVE, OPPOSITE (BMW DEALERSHIP) HT INTO DUMISANI MAKHAYE ROAD, LEFT ONTO UNNAMED GRAVEL ROAD (PICK UP/DROP YICK UP/ DROP RASSENGERS), NITO ALONG NTOKOZO ROAD, LEFT INTO UNNAMED AXI RANK (CNR MUSA/ NTOKOZO ROAD), INTO ALONG NTOKOZO ROAD, LEFT INTO UNNAMED YICK-UP PASSENGERS WE DO DROPS OFF ONLY AND PICK UP HOSTEL PASSENGERS).

ð		transport Department:		GAZETTE LGKZNG34-2023-NOV
4	Allounder South	Transport Province of KwaZulu-Natal		REGION: ALL
1)	Application Nur	nber: APP0164875	2)	Gazette Number: LGKZNG34-2023-NOV
3)	Applicant: PN M ID NO. 8312121: Association: SI		4)	Applicant Address: 33 EBNY DRIVE DURBAN NORTH 4051
5)	Existing Licenc ID NO. 6102105	e Holder: WM MHLONGO 564080	6)	Existing Licence Holder Address: 33 EBONY DRIVE GLEN ANIL 4051
7)	Type of applica	tion: DECEASED TRANSFER	8)	Operating Licence Number: LGKZN1403000445
9)	Vehicle Type: N		10)	1 X 15 (SEATED) + 0 (STANDING)
11)	Region: GREAT	ERNORTH		
12.1	FROM KWAMAS LEFT INTO MUS AREA (MOUNT INTO N2 FREEW OLD DUTCH RO LEFT INTO THE ALICE STREET FREEWAY AND	A ROAD THEN RIGHT INTO MALANDELA RO, ROYAL) AND RETURN ALONG THE SAME RO IAY SOUTH BOUND. AT E.B.CLOETE JUNCTI AD, THEN RIGHT INTO MARKET ROAD AND TAXI RANK NO.253. RETURN ROUTE: FROM AND RIGHT INTO MARKET ROAD AND RIGHT DRIVE BACKWARDS USING THE SAME FOR	SITUATED NEAR GOAT V AD AND RIGHT INTO HAY JUTE, LEFT INTO MALAN ON TURN LEFT INTO N3 RIGHT AGAIN INTO LEOP RANK NO.253 IN WARWI GAAIN INTO LEOPOLD S WARD ROUTE.	WORLD, TO DURBAN: FROM KWAMASHU HOSTEL TAXI RANK TURN YFIELDS ROAD, WHICH LEADS STRAIGHT INTO THE RESIDENTIAL IDELA ROAD, AND JOIN M25 AT N2 FREEWAY BRIDGE TURN RIGHT FREEWAY EASTBOUND, PASS TOLLGATE THEN TURN LEFT INTO POLD STREET. TURN RIGHT INTO WARWICK AVENUE AND THEN ICK AVENUE TURN LEFT INTO WARWICK AVENUE THEN RIGHT INTO STREET THEN JOIN CONONGATE ROAD AND PROCEED ALONG N3
12.2	FROM THE COF BRIDGE AND TU OR CONTINUE J UMGENI ROAD. AND JOIN QUEE STRAIGHT UP A ROUTE:FROM F STRAIGHT AND ROUTE.(B) OR FREEWAY. AT E	JRN RIGHT AND JOIN N2 FREEWAY AND THE ALONG NORTH COAST ROAD. TURN LEFT AT PASS DURBAN STATION STILL TRAVELLING IN STREET THEN DRIVE STRAIGHT UNTIL TI, ND TURN RIGHT INTO WARWICK AVENUE T IANK NO.253 WARWICK AVENUE TURN LEFT TURN LEFT INTO ALBERT STREET, THEN RI TURN RIGHT INTO MARKET ROAD THEN RIG	FROAD, EASTBOUND M2 EN DRIVE ALONG TOWAR I UMGENI BRIDGE AND F I THE SAME ROUTE AND JRNING RIGHT INTO RUS HEN TURN LEFT INTO TH INTO WARWICK AVENU GHT INTO UMGENI ROAI JATT INTO LEOPOLD STR	25 ON RAMP THEN PROCEED ALONG M25 PASS THE N2 FREEWAY RDS DURBAN USING AN APPROVED ROUTE OF THE ASSSOCIATION FOLLOW THE DIRECTION TO R102 CITY CENTRE ROUTE AND JOIN O THEN EITHER:(A) PROCEED TO SOLDIERS WAY AND TURN RIGHT SSELL STREET(B) OR TURN RIGHT INTO LEOPOLD STREET DRIVE HE MINIBUS TAXI RANK NO.253 WARWICK AVENUE.RETURN IE THEN RIGHT INTO ALICE STREET, THEN EITHER:(A) DRIVE D AND THEN DRIVE BACKWARDS USING THE SAME FORWARD IEET AND JOIN CONONGATE ROAD THEN PROCEED ON TO N3 LEFT INTO M25 AND LEFT AGAIN INTO MALANDELA ROAD THEN
12.3	2206S92206RK0	0049696 - FROM KWAMASHU HOSTEL TAXI I	RANK TO REDHILL RAILV	NAY STATION VIA BRIARDENE AREA:
	FROM KWAMASHU HOSTEL TURN LEFT INTO MUSA ROAD AND RIGHT INTO MALANDELA ROAD THEN RIGHT AGAIN INTO M25 . LEFT INTO INTO R102 PHOENIX & VERULAM TURN OFF, PROCEED ALONG AND TURN RIGHT INTO OLD NORTH COAST ROAD AND DRIVE STRAIGHT ALONG THE ROAD. TURN LEFT INTO NORTH COAST ROAD AND THEN RIGHT INTO ARDROSSAN ROAD AND TAKE AN IMMEDIATE LEFT INTO REDHILL RAILWAY STATION AND RETURN ALONG THE FORWARD ROUTE IN REVERSE.			
12.4	2206S92206U800053718 - KWAMASHU HOSTEL TAXI RANK TO SIBAYA CASINO & AND RETURN. FROM KWAMASHU HOSTEL TAXI RANK TURN LEFT INTO MUSA ROAD THEN RIGHT INTO MALANDELA ROAD AND RIGHT INTO M25 KWAMASHU HIGHWAY. AT N2 FREEWAY BRIDGE TURN LEFT INTO N2 FREEWAY NORTHBOUND. AND PROCEED ALONG N2 FREEWAY, TURN LEFT INTO SIBAYA DRIVE AND TURN RIGHT INTO SIBAYA CASINO TAXI RANK AND RETURN ALONG FORWARD ROUTE IN REVERSE.			
12.5	FROM KWAMAS	0053716 - KWAMASHU HOSTEL TO PINETO HU HOSTEL TAXI RANK TURN LEFT INTO MI STRAIGHT INTO THE RESIDENTIAL AREA AN	JSA ROAD THEN RIGHT	INTO MALANDELA ROAD AND RIGHT INTO HAYFIELDS ROAD,
	TURN LEFT AT I PROCEED STRA TURN RIGHT IN	NANDA ROAD OFF RAMP, PROCEED STRAIC AIGHT AND TURN LEFT INTO M32 THEN RIGH	GHT INTO UMGENI ROAD	EWAY BRIDGE TURN RIGHT INTO N2 FREEWAY SOUTH BOUND.) AND TURN RIGHT TOWARDS M19 WESTVILE NORTH DIRECTION. ROAD. CONTINUE ALONG AND TURN LEFT INTO SHEPSTONE ROAD D, LEFT INTO MOODIE STREET AND THEN RIGHT INTO HILL STREE
		NG AND TURN LEFT INTO M19 PASS ST JOH		ET AND LEFT INTO M31 OLD MAIN ROAD THEN LEFT INTO M13. FINUE ALONG BACK TO THE STARTING POINT USING THE SAME
12.6	FROM KWAMAS WHICH LEADS S MALANDELA RC PROCEED RIGH ROAD AND JOIN	STRAIGHT INTO MOUNT ROYAL RESIDENTIA DAD, AND JOIN M25 AND AT N2 FREEWAY BF IT AND JOIN N3 FREEWAY WESTBOUND TO\	JSA ROAD THEN RIGHT L AREA. AND RETURN A RIDGE TURN RIGHT INTO WARDS WESTVILLE. TUR FRAIGHT TO WESTVILLE	INTO MALANDELA ROAD AND RIGHT INTO HAYFIELDS ROAD, LONG HAYFIELDS ROAD BACKWARDS THEN TURN LEFT INTO) N2 FREEWAY SOUTH BOUND. AT E.B.CLOETE JUNCTION RN LEFT INTO SPINE ROAD OFF RAMP, PROCEED ALONG SPINE PRISON.NETURN ROUTE:FROM WESTVILLE PRISON DRIVE FORWARD ROUTE TO WESTVILLE PRISON.
12.7	RIGHT AND PRO ROYAL SET DO RAMP ONWARD JUCTION,TURN ROUTE DRIVE A	DCEED ALONG HAYFIELDS ROAD WHICH LE. WN AND PICK UP UP PASSENGERS AND DR IS M25 AND DRIVE ALONG SAME ROUTE AT LEFT AND JOIN N3 FREEWAY EASTWARDS,	ADS TO THE RESIDENTIA IVE BACK ALONG HAYFIE N2 FREEWAY BRIDGE TA PASS TOLLGATE AND TU I ROUTE NO.1 ABOVE.NE	MUSA ROAD AND THEN RIGHT INTO MALANDELA ROAD AND THEN AL AREA TO PICK UP POINTS IN MOUNT ROYAL AND AT MOUNT ELDS ROAD AND TURN LEFT TO MALANDELA ROAD AND JOIN ON AKE RIGHT TURN AND JOIN N2 SOUTH. AT EB CLOETE URN LEFT INTO RANK NO 253 ALONG WARWICK AVENUE RESERVE 3: IN ROUTE NO.4 ABOVE THERE ARE PICK UP POINTS AND DROP

		transport Department: Transport Province of KwaZulu-Natal	GAZETTE LGKZNG34-2023-NOV REGION: ALL
12.8	FROM KWAMAS RIGHT TO BANT PASSENGERS, I OFF-RAMP TO B RETURN JOURN FROM BRIDGE C	UBANHLE ROAD, PICK UP PASSENGER NTO MUSA ROAD, PICK UP PASSENGER HEJANE ROAD, RIGHT TO NKUNZANA R	EFT TO BHEJANE, INTO BRIDGE CITY BOULEVARD, RIGHT TO TORVALLE, RIGHT TO
	PASSENGERS, I UP PASSENGER	HU TAXI RANK TO MUSA ROAD, PICK UF LEFT TO MARUBI NOGANGA WAY, PICK IS, LEFT TO MALANDELA ROAD, PICK UF	PASSENGERS, INTO MALANDELA ROAD, PICK PASSENGERS, RIGHT TO HUNSLETT, PICK UP JP PASSENGERS, LEFT TO NOMASWAZI, PICK UP PASSENGERS, RIGHT TO HEIRESSES, PICK PASSENGERS, RIGHT TO M25, OFF-RAMP TO NTUZUMA ACCESS, RIGHT TO BOULEVARD, I RANK AND RETURN ON THE SAME ROUTE.
12.9	FROM SINAMUV GRAVEL ROAD (ROAD (PICK UP/ M25 AND TURN COROBRICK RC RETURN BACK / PASSENGERS), ALTERNATIVE R FROM SINAMUV	PICK UP/ DROP PASSENGERS), LEFT IN DROP PASSENGERS), RETURN ALONG RIGHT INTO NORTH COAST ROAD, RIGI AD, LEFT ONTO QUEEN NANDI DRIVE (F ALONG QUEEN NANDI DRIVE, TURN RIG RIGHT ONTO AND ALONG NTOKOZO RC IOUTE A TAXI RANK AT KWAMASHU HOSTEL T	CNR MUSA/ NTOKOZO ROAD) INTO AND ALONG NTOKOZO ROAD, LEFT INTO UNNAMED TO DUMISANI MAKHAYE ROAD, LEFT INTO LARK ROAD, INTO SWAN ROAD, INTO FLAMINGO SWAN ROAD, LARK ROAD, LEFT INTO DUMISANI MAKHAYE ROAD, RIGHT ONTO M25, ALONG IT INTO PRINCE MHLANGANA ROAD, ALONG PRINCE MHLANGANA ROAD AND JOIN ICK UP/ DROP PASSENGERS), ALONG QUEEN NANDI DRIVE, OPPOSITE (BMW DEALERSHIP) IT INTO DUMISANI MAKHAYE ROAD, LEFT ONTO UNNAMED GRAVEL ROAD (PICK UP/DROP IT INTO RANK AT KWAMASHU HOSTEL. AXI RANK (CNR MUSA/ NTOKOZO ROAD), INTO ALONG NTOKOZO ROAD, LEFT INTO UNNAMED TO DUMISANI MAKHAYE, RIGHT INTO AVOCA HIIL DRIVE, TURN RIGHT INTO DUMISANI
	MAKHAYE ROAD	D. LEFT INTO QUEEN NANDI DRIVE (NO F	PICK-UP PASSENGERS WE DO DROPS OFF ONLY AND PICK UP HOSTEL PASSENGERS).

		transport Department: Transport Province of KwaZulu-Natal		GAZETTE LGKZNG34-2023-NOV REGION: ALL
1)	Application Nun	nber: APP0163979	2)	Gazette Number: LGKZNG34-2023-NOV
3)	Applicant: JO JD NO. 2016/272 Association: NC		4)	Applicant Address: P.O BOX 211 DANHAUSER 3080
5)	Existing Licence ID NO. NOT APF	e Holder: NOT APPLICABLE PLICABLE	6)	Existing Licence Holder Address: NOT APPLICABLE
7)	Type of applicat	ion: NEW OPERATING LICENCE	8)	Operating Licence Number: NOTAVAILABLE
9)	Vehicle Type: B	US	10)	1 X 36+ (SEATED) + 0 (STANDING)
11)	Region: UTHUK	ELA		
12.1	KZPRERC29441 AND RETURN.	77 - FROM NO.4 GUTENBERG STREET, NEWCAST	LE TO PRE-ARRAN	GED PICK-UP POINTS WITHIN THE PROVINCE OF KWAZULU NATAL

5		transport		
Z		Transport Province of KwaZulu-Natal		REGION: ALL
1)	Application Nur	nber: APP0164873	2)	Gazette Number: LGKZNG34-2023-NOV
3)	Applicant: PN M ID NO. 83121212 Association: SI		4)	Applicant Address: 33 EBONY DRIVE DURBAN NORTH 4051
5)	Existing Licence ID NO. 61021055	e Holder: WM MHLONGO 564080	6)	Existing Licence Holder Address: 33 EBONY DRIVE GLEN ANIL 4051
7)	Type of applicat	tion: DECEASED TRANSFER	8)	Operating Licence Number: LGKZN1403000424
9)	Vehicle Type: M		10)	1 X 15 (SEATED) + 0 (STANDING)
11)	Region: GREAT			
12.1	2206S92206RK0	0049696 - FROM KWAMASHU HOSTEL TAXI RANK TO REDH	ILL RAILV	VAY STATION VIA BRIARDENE AREA:
	PHOENIX & VER LEFT INTO NOR	ULAM TURN OFF, PROCEED ALONG AND TURN RIGHT INTO	O OLD NO	DELA ROAD THEN RIGHT AGAIN INTO M25 . LEFT INTO INTO R102 ORTH COAST ROAD AND DRIVE STRAIGHT ALONG THE ROAD. TURN AKE AN IMMEDIATE LEFT INTO REDHILL RAILWAY STATION AND
12.2	FROM KWAMAS HIGHWAY. AT N		N RIGHT HBOUND.	NTO MALANDELA ROAD AND RIGHT INTO M25 KWAMASHU AND PROCEED ALONG N2 FREEWAY, TURN LEFT INTO SIBAYA
12.3	FROM KWAMAS	0053716 - KWAMASHU HOSTEL TO PINETOWN VIA NEW G HU HOSTEL TAXI RANK TURN LEFT INTO MUSA ROAD THE ITRAIGHT INTO THE RESIDENTIAL AREA AND RETURN ALC	N RIGHT	NTO MALANDELA ROAD AND RIGHT INTO HAYFIELDS ROAD,
	TURN LEFT AT I PROCEED STRA TURN RIGHT IN	NANDA ROAD OFF RAMP, PROCEED STRAIGHT INTO UMGE NIGHT AND TURN LEFT INTO M32 THEN RIGHT INTO BLAIR /	ENI ROAD ATHOLL F	EWAY BRIDGE TURN RIGHT INTO N2 FREEWAY SOUTH BOUND. AND TURN RIGHT TOWARDS M19 WESTVILLE NORTH DIRECTION. IOAD. CONTINUE ALONG AND TURN LEFT INTO SHEPSTONE ROAD. D, LEFT INTO MOODIE STREET AND THEN RIGHT INTO HILL STREET
		NG AND TURN LEFT INTO M19 PASS ST JOHN?S AVENUE A		T AND LEFT INTO M31 OLD MAIN ROAD THEN LEFT INTO M13. INUE ALONG BACK TO THE STARTING POINT USING THE SAME
12.4	2206S92206P900053717 - KWAMASHU HOSTEL TAXI RANK TO WESTVILLE PRISON. FROM KWAMASHU HOSTEL TAXI RANK TURN LEFT INTO MUSA ROAD THEN RIGHT INTO MALANDELA ROAD AND RIGHT INTO HAYFIELDS ROAD, WHICH LEADS STRAIGHT INTO MOUNT ROYAL RESIDENTIAL AREA. AND RETURN ALONG HAYFIELDS ROAD BACKWARDS THEN TURN LEFT INTO MALANDELA ROAD, AND JOIN M25 AND AT N2 FREEWAY BRIDGE TURN RIGHT INTO N2 FREEWAY SOUTH BOUND. AT E.B.CLOETE JUNCTION PROCEED RIGHT AND JOIN N3 FREEWAY WESTBOUND TOWARDS WESTVILLE. TURN LEFT INTO SPINE ROAD OFF RAMP, PROCEED ALONG SPINE ROAD AND JOIN SPINE ROAD EXTENSION WHICH LEADS STRAIGHT TO WESTVILLE PRISON.RETURN ROUTE:FROM WESTVILLE PRISON DRIVE BACKWARDS USING THE SAME FORWARD ROUTE AS REFLECTED ABOVE IN THE FORWARD ROUTE TO WESTVILLE PRISON.			
12.5	KZPRERC2741758 - FORWARD JOURNEY FROM KWAMASHU HOSTEL TO MUSA ROAD RIGHT TO NTOKOZO ROAD, PICK UP PASSENGERS, RIGHT TO JABULA ROAD, PICK UP PASSENGERS, RIGHT TO BANTUBANHLE ROAD, PICK UP PASSENGERS, LEFT TO SIVUMELWANO ROAD, PICK UP PASSENGER INTO XOLANI ROAD, PICK UP PASSENGERS, INTO MUSA ROAD, PICK UP PASSENGERS, RIGHT TO MALANDELA ROAD, PICK UP PASSENGERS, INTO M25, PICK UP PASSENGERS, OFF-RAMP TO BHEJANE ROAD, RIGHT TO NKUNZANA ROAD, TO BRIDGE CITY TAXI RANK.			
	RETURN JOURNEY FROM BRIDGE CITY TAXI RANK TO NKUNZANA ROAD, LEFT TO BHEJANE, INTO BRIDGE CITY BOULEVARD, RIGHT TO TORVALLE, RIGHT TO MALANDELA ROAD, LEFT TO MUSA ROAD, TO KWAMASHU TAXI RANK.			
	PASSENGERS, I UP PASSENGEF RIGHT TO NKUN	HU TAXI RANK TO MUSA ROAD, PICK UP PASSENGERS, IN: LEFT TO MARUBI NOGANGA WAY, PICK UP PASSENGERS, I IS, LEFT TO MALANDELA ROAD, PICK UP PASSENGERS, RI IZANA ROAD, LEFT TO BRIDGE CITY TAXI RANK AND RETU	LEFT TO I GHT TO M	NDELA ROAD, PICK PASSENGERS, RIGHT TO HUNSLETT, PICK UP NOMASWAZI, PICK UP PASSENGERS, RIGHT TO HEIRESSES, PICK 125, OFF-RAMP TO NTUZUMA ACCESS, RIGHT TO BOULEVARD, HE SAME ROUTE.
12.6	KZPRERC2844168 - 3.1. SINAMUVA TO KWA-MASHU FROM SINAMUVA TAXI RANK AT KWA-MASHU HOSTEL (CNR MUSA/ NTOKOZO ROAD) INTO AND ALONG NTOKOZO ROAD, LEFT INTO UNNAMED GRAVEL ROAD (PICK UP/ DROP PASSENGERS), LEFT INTO DUMISANI MAKHAYE ROAD, LEFT INTO LARK ROAD, INTO SWAN ROAD, INTO FLAMINGO ROAD (PICK UP/ DROP PASSENGERS), RETURN ALONG SWAN ROAD, LARK ROAD, LEFT INTO DUMISANI MAKHAYE ROAD, RIGHT ONTO M25, ALONG M25 AND TURN RIGHT INTO NORTH COAST ROAD, RIGHT INTO PRINCE MHLANGANA ROAD, ALONG PRINCE MHLANGANA ROAD AND JOIN COROBRICK ROAD, LEFT ONTO QUEEN NANDI DRIVE (PICK UP/ DROP PASSENGERS), ALONG QUEEN NANDI DRIVE, OPPOSITE (BMW DEALERSHIP) RETURN BACK ALONG QUEEN NANDI DRIVE, TURN RIGHT INTO DUMISANI MAKHAYE ROAD, LEFT ONTO UNNAMED GRAVEL ROAD (PICK UP/DROP PASSENGERS), RIGHT ONTO AND ALONG NTOKOZO ROAD TO RANK AT KWAMASHU HOSTEL. ALTERNATIVE ROUTE			
	GRAVEL ROAD	(PICK UP/ DROP PASSENGERS), LEFT INTO DUMISÀNI MAK	HAYE, RI	(OZO ROAD), INTO ALONG NTOKOZO ROAD, LEFT INTO UNNAMED GHT INTO AVOCA HIIL DRIVE, TURN RIGHT INTO DUMISANI NO DROPS OFF ONLY AND PICK UP HOSTEL PASSENGERS).

	transport Department: Transport Province of KwaZulu-Natal		GAZETTE LGKZNG34-2023-NOV REGION: ALL
1)	Application Number: APP0163010	2)	Gazette Number: LGKZNG34-2023-NOV
3)	Applicant: AF LANGA ID NO. 7903270919085 Association: NOT AVAILABLE	4)	Applicant Address: 21807 TSHELIMNYAMA ROAD TSHELIMNYAMA PINETOWN 3610
5)	Existing Licence Holder: NOT APPLICABLE ID NO. NOT APPLICABLE	6)	Existing Licence Holder Address: NOT APPLICABLE
7)	Type of application: NEW OPERATING LICENCE	8)	Operating Licence Number: NOTAVAILABLE
9)	Vehicle Type: OTHER	10)	1 X 0 (SEATED)
11)	Region: ETHEKWENI AND ILEMBE		
12.1	I KZPRERC2948391 - SCHOLARS AND THEIR PERSONAL EFFECTS: HOUSE NO.21807 TSHELIMNYAMA ROAD TO AYS PRIMARY SCHOOL FROM HOUSE NO.21807 TSHELIMNYAMA ROAD I DRIVE TO THE FIRST PICK UP AT 06H10AM HOUSE NO.2908 NKAZIMULO ROAD I PICK UP 2 CHILDREN, AT HOUSE NO.3005 NKAZIMULO ROAD I PICK UP A CHILD AT 06H15 THEN CARRY ON STRAIGHT TO TSHELIMNYAMA ROAD AT HOUSE NO.29451 AT 06H20 TO PICK UP 1 CHILD, I DRIVE DOWN THE ROAD AT HOUSE NO.21922 TSHELIMNYAMA ROAD, I THEN PICK UP 2 CHILDREN AT 06H25 THEN GOING STRAIGHT TO HOUSE NO.21906 TSHELIMNYAMA ROAD AT 06H25 FOR 2 CHILDREN AT 06H30 AND ANOTHER PICK UP 2 THOUSE NO.21981 TSHELIMNYAMA ROAD FOR 1 CHILD AT 06H35 I DRIVE TO HOUSE NO.E162 TSHELIMNYAMA ROAD TO PICK UP 3 CHILDREN TAKING A SHORT RIGHT TO NGOJE ROAD AT HOUSE NO.22233, THEN AT 06H40 I DRIVE FOR THE LAST PICK UP 0 2 CHILDREN STRAIGHT FROM THE LAST PICK UP TO A DROP OFF AT 07H20 AT AYS PRIMARY SCHOOL AT CHATSWORTH FOR ALL 14 CHILDREN.		

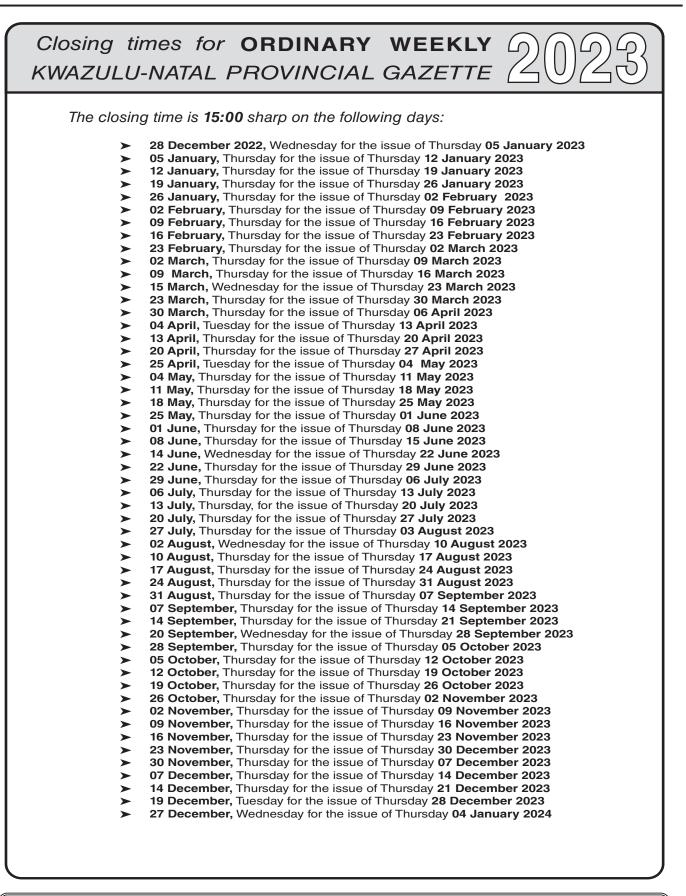
*	transport		GAZETTE
2	Department:		••••
- 2	Transport		LGKZNG34-2023-NOV
	Province of KwaZulu-Natal		REGION: ALL
1)	Application Number: APP0164853	2)	Gazette Number: LGKZNG34-2023-NOV
3)	Applicant: PN MHLONGO ID NO. 8312121242086 Association: SINAMUVA TAXI ASSOCIATION	4)	Applicant Address: 33 EBONY DRIVE DURBAN NORTH 4051
5)	Existing Licence Holder: WM MHLONGO ID NO. 6102105564080	6)	Existing Licence Holder Address: 33 EBONY DRIVE GLEN ANIL 4051
7)	Type of application: DECEASED TRANSFER	8)	Operating Licence Number: LGKZN1403000446
9)	Vehicle Type: MINIBUS	10)	1 X 14 (SEATED) + 0 (STANDING)
11)	Region: GREATER NORTH	,	
12.1	2206S92206RK00049696 - FROM KWAMASHU HOSTEL TAXI RANK TO RE	DHILL RAILV	VAY STATION VIA BRIARDENE AREA:
	FROM KWAMASHU HOSTEL TURN LEFT INTO MUSA ROAD AND RIGHT IF PHOENIX & VERULAM TURN OFF, PROCEED ALONG AND TURN RIGHT II LEFT INTO NORTH COAST ROAD AND THEN RIGHT INTO ARDROSSAN R RETURN ALONG THE FORWARD ROUTE IN REVERSE.	NTO OLD NC	ORTH COAST ROAD AND DRIVE STRAIGHT ALONG THE ROAD. TURN
12.2	2206S92206U800053718 - KWAMASHU HOSTEL TAXI RANK TO SIBAYA C/ FROM KWAMASHU HOSTEL TAXI RANK TURN LEFT INTO MUSA ROAD TI HIGHWAY. AT N2 FREEWAY BRIDGE TURN LEFT INTO N2 FREEWAY NO' DRIVE AND TURN RIGHT INTO SIBAYA CASINO TAXI RANK AND RETURN	HEN RIGHT I RTHBOUND.	INTO MALANDELA ROAD AND RIGHT INTO M25 KWAMASHU AND PROCEED ALONG N2 FREEWAY, TURN LEFT INTO SIBAYA
12.3	2206S92206RK00053716 - KWAMASHU HOSTEL TO PINETOWN VIA NEW FROM KWAMASHU HOSTEL TAXI RANK TURN LEFT INTO MUSA ROAD TI WHICH LEADS STRAIGHT INTO THE RESIDENTIAL AREA AND RETURN A	HEN RIGHT	INTO MALANDELA ROAD AND RIGHT INTO HAYFIELDS ROAD,
	BACKWARDS THEN TURN LEFT INTO MALANDELA ROAD, AND JOIN M25 AT N2 FREEWAY BRIDGE TURN RIGHT INTO N2 FREEWAY SOUTH BOUND. TURN LEFT AT INANDA ROAD OFF RAMP, PROCEED STRAIGHT INTO UMGENI ROAD AND TURN RIGHT TOWARDS M19 WESTVILLE NORTH DIRECTION. PROCEED STRAIGHT AND TURN LEFT INTO M32 THEN RIGHT INTO BLAIR ATHOLL ROAD. CONTINUE ALONG AND TURN LEFT INTO SHEPSTONE ROAD. TURN RIGHT INTO M19 ST JOHN?S AVENUE AND TURN RIGHT INTO OLD MAIN ROAD, LEFT INTO MOODIE STREET AND THEN RIGHT INTO HILL STREET AND FINALLY LEFT INTO HILL STREET TAXI RANK		
	.RETURN ROUTE:FROM PINETOWN TAXI RANK TURN LEFT INTO ANDER CONTINUE ALONG AND TURN LEFT INTO M19 PASS ST JOHN?S AVENUE FORWARD ROUTE.		
12.4	2206592206P90053717 - KWAMASHU HOSTEL TAXI RANK TO WESTVILLE PRISON. FROM KWAMASHU HOSTEL TAXI RANK TURN LEFT INTO MUSA ROAD THEN RIGHT INTO MALANDELA ROAD AND RIGHT INTO HAYFIELDS ROAD, WHICH LEADS STRAIGHT INTO MOUNT ROYAL RESIDENTIAL AREA. AND RETURN ALONG HAYFIELDS ROAD BACKWARDS THEN TURN LEFT INTO MALANDELA ROAD, AND JOIN M25 AND AT N2 FREEWAY BRIDGE TURN RIGHT INTO N2 FREEWAY SOUTH BOUND. AT E.B.CLOETE JUNCTION PROCEED RIGHT AND JOIN N3 FREEWAY WESTBOUND TOWARDS WESTVILLE. TURN LEFT INTO SPINE ROAD OFF RAMP, PROCEED ALONG SPINE ROAD AND JOIN SPINE ROAD EXTENSION WHICH LEADS STRAIGHT TO WESTVILLE PRISON.RETURN ROUTE:FROM WESTVILLE PRISON DRIVE BACKWARDS USING THE SAME FORWARD ROUTE AS REFLECTED ABOVE IN THE FORWARD ROUTE TO WESTVILLE PRISON.		
12.5	KZPRERC2741758 - FORWARD JOURNEY FROM KWAMASHU HOSTEL TO MUSA ROAD RIGHT TO NTOKOZO ROAD, PICK UP PASSENGERS, RIGHT TO JABULA ROAD, PICK UP PASSENGERS, RIGHT TO BANTUBANHLE ROAD, PICK UP PASSENGERS, LEFT TO SIVUMELWANO ROAD, PICK UP PASSENGER INTO XOLANI ROAD, PICK UP PASSENGERS, INTO MUSA ROAD, PICK UP PASSENGERS, RIGHT TO MALANDELA ROAD, PICK UP PASSENGERS, INTO M25, PICK UP PASSENGERS, OFF-RAMP TO BHEJANE ROAD, RIGHT TO NKUNZANA ROAD, TO BRIDGE CITY TAXI RANK.		
	RETURN JOURNEY FROM BRIDGE CITY TAXI RANK TO NKUNZANA ROAD, LEFT TO BHEJAN MALANDELA ROAD, LEFT TO MUSA ROAD, TO KWAMASHU TAXI RANK.	e, into brie	DGE CITY BOULEVARD, RIGHT TO TORVALLE, RIGHT TO
	ALTERNATIVE ROUTE FROM KWAMASHU TAXI RANK TO MUSA ROAD, PICK UP PASSENGERS, PASSENGERS, LEFT TO MARUBI NOGANGA WAY, PICK UP PASSENGER UP PASSENGERS, LEFT TO MALANDELA ROAD, PICK UP PASSENGERS, RIGHT TO NKUNZANA ROAD, LEFT TO BRIDGE CITY TAXI RANK AND RE	S, LEFT TO I RIGHT TO M	NOMASWAZI, PICK UP PASSENGERS, RIGHT TO HEIRESSES, PICK //25, OFF-RAMP TO NTUZUMA ACCESS, RIGHT TO BOULEVARD,

ð		transport		GAZETTE
2		Transport		
	ARASSIRUNG SAND	Province of KwaZulu-Natal		REGION: ALL
1)	Application Nu	mber: APP0156903	2)	Gazette Number: LGKZNG34-2023-NOV
3)	Applicant: RTR ID NO. 6401145 Association: FC		4)	Applicant Address: NO 2 AHMED RD ISIPINGO 4110
5)	Existing Licenc ID NO. NOT API	e Holder: NOT APPLICABLE PLICABLE	6)	Existing Licence Holder Address: NOT APPLICABLE
7)	Type of applica	tion: NEW OPERATING LICENCE	8)	Operating Licence Number: NOTAVAILABLE
9)	Vehicle Type: M	NINIBUS	10)	1 X 15 (SEATED) + 0 (STANDING)
11)	Region: NINGIZ	MU 1		
12.1	2206PT21004R0	0051023 - FOLWENI TO DURBAN		
	NATHANIEN HP RIGHT R102/PR	SCHOOL, TURN RIGHT R603, LEFT M35, LEFT OLD MA	IN ROAD, INTO	DRE, ZAMAKAHLE STORE, CHARLES SABLEO HIGH SCHOOL,) JEFFELS ROAD, INTO WILCOX ROAD, PASS TRADE CENTRE, IT WARWICK AVENUE, INTO UNIVERSITY AVENUE AND PROCEED
	RETURN TRIP.			
	PARK STREET, LEFT WILCOX F	INTO M4 / INKOSI ALBERT LUTHULI HIGHWAY, LEFT N2	2, PASS DURB UKAZI TOWNS	T SYRINGA ROAD, LEFT BEREA ROAD, INTO WEST STREET, RIGHT AN INTERNATIONAL AIRPORT, TURN RIGHT PROSPECTON ROAD, HIP, AFTER MBHOKODWENI BRIDGE, PICK AND DROP OFF
12.2	2206PT2202JB0	0051019 - 2. FOLWENI TO JACOBS.		
	FROM FOLWENI TAXI RANK ON NDABEZITHA ROAD, PROCEED ALONG NDABEZITHA ROAD, TURN RIGHT M35, TURN LEFT TO OLD MAIN ROAD, INTO JEFFELS ROAD, INTO WILCOX ROAD, PASS TRADE CENTRE, TURN RIGHT TO PROSPECTON ROAD, TURN LEFT INTO N2, PASS DURBAN INTERNATIONAL AIRPORT, LEFT INTO INKOSI ALBERT LUTHULI HIGHWAY, TURN OFF MEREWENT, RIGHT DURANTA ROAD, TURN LEFT LANSDOWNE ROAD, RIGHT LERWICK ROAD, LEFT CHAMBERLAIN ROAD, LEFT BLUFF ROAD, TURN RIGHT BLAFOUR ROAD, PROCED STRAIGHT THEN TURN LEFT INTO TEAKWOOD ROAD, INTO JACOBS ROAD, TURN AROUND AT THE M4 INTERCHANGE, BACK ALONG BALFOUR ROAD, RIGHT INTO QUALITY STREET, LEFT M4 / INKOSI ALBERT LUTHULI HIGHWAY, LEFT N2, RIGHT PROSPECTON ROAD, LEFT OLD MAIN ROAD, RIGHT TO JADWAT STREET, INTO ISIPINGO TAXI RANK.			PECTON ROAD, TURN LEFT INTO N2, PASS DURBAN F MEREWENT, RIGHT DURANTA ROAD, TURN LEFT LANSDOWNE N RIGHT BLAFOUR ROAD, PROCEED STRAIGHT THEN TURN LEFT NGE, BACK ALONG BALFOUR ROAD, RIGHT INTO QUALITY
12.3	2206PT2206MF0	00051020 - 3. FOLWENI TO PROSPECTON.		
	ROAD, TURN RI		DTA COMPANY	D, TURN RIGHT M35, PROCEED ALONG M35, LEFT INTO OLD MAIN ', TURN LEFT TO THE AVENUE EAST, TURN RIGHT PROSPECTON ISIPINGO.
12.4	2206PT2209WC00051018 - FOLWENI TO ISIPINGO FROM ISIPINGO RANK ON JADWAT STREET, RIGHT OLD MAIN ROAD, TURN RIGHT TO M35, PROCEED TOWARDS MALUKAZI TOWNSHIP. AFTER PASSING MBHOKODWENI BRIDGE, DROPPING AND PICKING OF PASSENGERS GOING TO FOLWENI, PASSING EMATSHENI AMHLOPHE, NSIMBINI, POLICE STATION, NKONKA RESERVE, DODOZA RESERVE, FOLWENI GARAGE, FOLWENI POLICE STATION, TURN LEFT NDABEZITHA ROAD, INTO FOLWENI TAXI RANK AND RETURN BACK ON THE SAME ROUTE.			
12.5	2206PT2209WC	00051021 - 4. FOLWENI TO WINKELSPRUIT.		
	ROAD, TURN RI AMANZIMTOTI,	GHT INTO KINGSWAY, OVER MBHOKODWENI BRIDGE,	, PASS ATHLÓI WINKELSPRUI	LEFT OLD MAIN ROAD, TURN RIGHT JEFFELS ROAD, INTO JOYNER NE PARK, KINGSWAY HOSPITAL, PROCEED ALONG R102, PASS T TESTING CENTRE, ALONG R102, BECOMING KINGSWAY, INTO
12.6	2206PT2209WC	00051022 - 5. GOLOKODO RESERVE TO ISIPINGO		
	M35, PASSING /	AMATSHE AMHLOPHE RESERVE, NKONKA RESERVE, M	NSIMBINI POLI	RN RIGHT M35, PASSING MALUKAZI TOWNSHIP, PROCEED ALONG CE STATION, TURN LEFT GOLOKODO HIGHWAY, PASS GOLOKODO URCH, RETURN TO ISIPINGO RANK ON THE SAME ROUTE.

		transport Department: Transport Province of KwaZulu-Natal		GAZETTE LGKZNG34-2023-NOV REGION: ALL
1)	Application Num	nber: APP0159669	2)	Gazette Number: LGKZNG34-2023-NOV
3)	Applicant: S DU ID NO. 81090104 Association: NC	10083	4)	Applicant Address: PO BOX 71024 RICHARDS BAY 3900
5)	Existing Licence ID NO. NOT APP	• Holder: NOT APPLICABLE ·LICABLE	6)	Existing Licence Holder Address: NOT APPLICABLE
7)	Type of applicat	ion: NEW OPERATING LICENCE	8)	Operating Licence Number: NOTAVAILABLE
9)	Vehicle Type: M	ETERED TAXI	10)	1 X 0-8 (SEATED) + 0 (STANDING)
11)	Region: KING CI	ETSHWAYO		
12.1	KZPRERC294363	88 - FROM MANDLANZINI STAND 326 IN RICHARDS	BAY TO DIFFERE	NT DESTINATIONS WITHIN 50KM RADUIS AND RETURN.

		transport Department: Transport Province of KwaZulu-Natal		GAZETTE LGKZNG34-2023-NOV REGION: ALL
1)	Application Nur	nber: APP0143028	2)	Gazette Number: LGKZNG34-2023-NOV
3)	Applicant: MP S ID NO. 65043053 Association: KI		4)	Applicant Address: PO BOX 5503 ESHOWE 3815
5)	Existing Licenc ID NO. NOT APP	e Holder: NOT APPLICABLE PLICABLE	6)	Existing Licence Holder Address: NOT APPLICABLE
7)	Type of applica	tion: NEW OPERATING LICENCE	8)	Operating Licence Number: LKNKZN0116995
9)	Vehicle Type: N	IINIBUS	10)	1 X 14 (SEATED) + 0 (STANDING)
11)	Region: KING C	ETSHWAYO		
12.1	FROM RANK A: MAHLABEKUFE HOSPITAL TURI DROP, CHAMPS	NI PICK AND DROP, SIZA GARAGE PICK AND DROP, N RIGHT INTO OSBORN ROAD, MAJOVAS- PICK UP /	, KANGELA STREE AND DROP, ESHO	AND DROP, TURN RIGHT INTO MB MTHIYANE ROAD, T VIA ESHOWE HOSPITAL- PICK AND DROP, FROM ESHOWE WE SPAR- PICK UP AND DROP, TOTAL GARAGE- PICK UP AND K UP AND DROP, TURN RIGHT INTO DR. TOM MCHUGH ROAD TO
12.2	FROM RANK B: SPAR - PICK UP MAHLABEKUFEI UP AND DROP. TO KWAMKHIZE DROP, TO ESON DROP, TO EJIKE AND DROP. TUF	AND DROP, TURN RIGHT INTO KANGELA STREET, NI-PICK UP AND DROP, TO KWAMONDI TRIBAL COU TURN RIGHT INTO NKOSI NWANDWE STREET, GUG -PICK UP AND DROP, TO WELFARE-PICK UP AND D ITWENI-PICK UP AND DROP, TO EJIKENI-PICK UP A NI LESIBILI-PICK UP AND DROP. TURN RIGHT INTO	ACROSS R66 INT IRT-PICK UP AND IABEDELE-PICK U IROP. TURN LEFT ND DROP, TO NAZ PRINCE G. ZULU CK AND DROP TO	ICK UP AND DROP, TURN LEFT INTO OSBORN ROAD TO ESHOWE OMB MTHIYANE STREET, SIZA GARAGE-PICK UP AND DROP, DROP, TO ESIKHALENI-PICK UP AND DROP, VIA NKWEZELA PICK P AND DROP, TO ROMAN CATHOLIC CHURCH-PICK UP AND DROP, INTONDLELA STREET, EM'GWAOENI OWEHLAYO-PICK UP AND ZARINE CHURCH-PICK AND DROP, TO EBHANOYINI-PICK AND STREET, KWAMASEKO PICK UP AND DROP, TO ES'BAYENI-PICK DENKANYEZINI-PICK UP AND DROP. TO ESITOBIHINI SEBHASI- O NDLELA ROUTE, TO RANK A.

This gazette is also available free online at www.gpwonline.co.za



Printed by and obtainable from the Government Printer, Bosman Street, Private Bag X85, Pretoria, 0001. Contact Centre Tel: 012-748 6200. eMail: info.egazette@gpw.gov.za Publications: Tel: (012) 748 6053, 748 6061, 748 6065