

KwaZulu-Natal Province KwaZulu-Natal Provinsie Isifundazwe saKwaZulu-Natali

Provincial Gazette • Provinsiale Koerant • Igazethi Yesifundazwe


(Registered at the post office as a newspaper) • (As 'n nuusblad by die poskantoor geregistreer) (Irejistiwee njengephephandaba eposihhovisi)

Vol: 18

PIETERMARITZBURG 4 JANUARY 2024 4 JANUARIE 2024

No: 2640

Part 1 of 3



IMPORTANT NOTICE:

THE GOVERNMENT PRINTING WORKS WILL NOT BE HELD RESPONSIBLE FOR ANY ERRORS THAT MIGHT OCCUR DUE TO THE SUBMISSION OF INCOMPLETE / INCORRECT / ILLEGIBLE COPY.

No future queries will be handled in connection with the above.

Contents

No.		Gazette No.	Page No.
	PROVINCIAL NOTICES • PROVINSIALE KENNISGEWINGS		
635	Road Carrier Permit: KwaZulu-Natal	2640	3

PROVINCIAL NOTICES • PROVINSIALE KENNISGEWINGS

PROVINCIAL NOTICE 635 OF 2024

		transport Department: Transport Province of KwaZulu-Natal		GAZETTE LGKZNG35-2023-NOV REGION: ALL
1)	Application Num	ber: APP0166250	2)	Gazette Number: LGKZNG35-2023-NOV
3)	Applicant: KJ NZ ID NO. 62123154 Association: ZAI		4)	Applicant Address: L256 UMLAZI UMLAZI 4066
5)	Existing Licence ID NO. NOT APP	Holder: NOT APPLICABLE LICABLE	6)	Existing Licence Holder Address: NOT APPLICABLE
7)	Type of applicati	on: NEW OPERATING LICENCE	8)	Operating Licence Number: LGKZN1003000797
9)	Vehicle Type: MI	DIBUS	10)	1 X 17-35 (SEATED) + 0 (STANDING)
11)	Region: UGU-OG	GWINI		
12.1	PORT SHEPSTOR ROAD TO OFF LO			IBBERDENE, FAFA, UMKOMAAS, AMANZIMTOTI JOINING JOURNEY JRN TO PORT SHEPSTONE OFFLOAD, UMTHWALUME, HIBBERDENE
12.2	PORT SHEPSTOR	054977 - 2. PORT SHEPSTONE TO UMZINTO NE TAXI RANK ALONG RYDER STREET JOINING R102 TO I NE TAXI RANK OFF LOAD FAFA, HIBBERDENE DIRECT TO		N JOINING SEZELA ROAD TO UMZINTO TAXI RANK RETURN TO EPSTONE TAXI RANK.

		transport Department: Transport Province of KwaZulu-Natal		GAZETTE LGKZNG35-2023-NOV REGION: ALL
1)	Application Nur	nber: APP0162339	2)	Gazette Number: LGKZNG35-2023-NOV
3)	Applicant: N LE ID NO. 73093053 Association: DC		4)	Applicant Address: PO BOX 145 SHAKASKRAAL, 4430
5)	Existing Licence ID NO. NOT APP	e Holder: NOT APPLICABLE PLICABLE	6)	Existing Licence Holder Address: NOT APPLICABLE
7)	Type of applicat	tion: NEW OPERATING LICENCE	8)	Operating Licence Number: NOTAVAILABLE
9)	Vehicle Type: M	IIDIBUS	10)	1 X 22 (SEATED) + 0 (STANDING)
11)	Region: ILEMBE	1		
12.1	BALLITO VIA SH FROM BALLITO UMHLALI,SHAKA	0047557 - SHAKASKRAAL - TONGAAT IAKASKRAAL TO TONGAAT BUSINESS PARK TAXI RANK (PICK UP PASSENGERS) J(AHEAD, COMPENSATION AND FRASERS AND DROPPING SERS, SHAKASHEAD, COMPENSATION, UMHLALI, SHAKA	OFF IN TOW	N CENTRE AT TONGAAT TAXI RANK AND RETURN ALONG SAME
12.2	FROM BALLITO OCEAN DRIVE, S TOWNSHIP, GLE	SHEFFIELD DRIVE, MR474, N2 TO SHAKA'S HEAD, R102, U	MHLALI VILLA	LIITO DRIVE, COMPENSATION BEACH ROAD, DOLPHIN CRESCENT, GE,R102 TO SHAKA KRAAL, NKOBONGO 2 TO STANGER TOWN CENTRE AND RETURN ALONG SAME ROUTE
12.3	FROM BALLITO BALLITO DRIVE,			AN DRIVE, DOLPHIN CRESCENT, COMPENSATION BEACH ROAD, N HIGHWAY TO TONGAAT TOWN CENTRE FOR DROP OFF AND
12.4	FROM BALLITO	0047561 - BALLITO TO DURBAN BUSINESS PARK TAXI RANK,PICK UP,ALONG M4 SOUTH O BALLITO BUSINESS PARK.	H,ZIMBALI (PI	CK UP) TO DURBAN CITY CENTRE PICK UP AND RETURN ALONG
12.5			WA ROAD,R3	4, TO "A" TAXI RANK DROPPING OFF ONLY AND RETURN EMPTY TO
12.6	2206LS2206LS00	0047564 - BALLITO TO DRIEFONTEIN		
		BUSINESS PARK TAXI RANK, PICK UP,SHAKASKRAAL T. O BALLITO BUSINESS PARK TAXI RANK.	AXI RANK TO	DRIEFONTEIN (DROP OFF AND PICK UP) AND RETURN ALONG
12.7	FROM BALLITO	0047565 - BALLITO TO GLENDALE BUSINESS PARK,PICKING UP AND DROPPING OFF ALO 3 SAME ROUTE TO BALLITO BUSINESS PARK PICKING U		ASHEAD, UMHLALI, BHIDAKHONA PRIMARY, GLENDALE SAPS AND NG OFF ALONG THE ROAD.

2	transport Department: Transport Province of KwaZulu-Natal		GAZETTE LGKZNG35-2023-NOV REGION: ALL		
1)	Application Number: APP0166586	2)	Gazette Number: LGKZNG35-2023-NOV		
3)	Applicant: MJ MTHEMBU ID NO. 6612215295086 Association: SONKE LONG DISTANCE TAXI ASSO	4) CIATION	Applicant Address: NO 54 KEMP PLACE QUEENSBURG 4093		
5)	Existing Licence Holder: NOT APPLICABLE ID NO. NOT APPLICABLE	6)	Existing Licence Holder Address: NOT APPLICABLE		
7)	Type of application: NEW OPERATING LICENCE	8)	Operating Licence Number: NOTAVAILABLE		
9)	Vehicle Type: MIDIBUS	10)	1 X 17 (SEATED) + 0 (STANDING)		
11)	Region: DURBAN CENTRAL				
12.1	 1 21004R3202M910055768 - DURBAN TO STERKSPRUIT FROM LONG DISTANCE TAXI RANK (NATAL TECHNIKON CORNER SMITH STREET) IN THE CITY OF DURBAN (KZN), INTO MOORE ROAD, JOINING M4 BECOMING N2 PROCEEDING WITH R61, TURN RIGHT AT MAGUSHENI, PASS MT FRERE, UMTATA, PASS ENGCOBO, TURN RIGHT UP TO STERSPRUIT TAXI RANK AND RCETURN USING THE SAME ROUTE. 				
12.2	2206LS3202Y710055759 - DURBAN TO LIBODE FROM LONG DISTANCE TAXI RANK (NATAL TECHNICON CORNER SMITH STREET), IN THE CITY OF DURBAN (KZN), INTO MOORE ROAD, JOIN M4 WHICH BECOMES N2, PROCEEDING WITH R61 TO LIBODE. RETURN ROUTE SAME AS PER FORWARD ROUTE.				
12.3	2206LS32035310055761 - DURBAN TO TABANKULU.				
			IN THE CITY OF DURBAN (KZN) INTO MOORE ROAD, JOINING M4, YLIFF, TURN LEFT AT PHUTHI PROCEED TO TABANKULU. RETURN		
			IE ROUTE. RETURN ROUTE DROP OFF PASSENGERS AFTER SS THERE IS AN AGREEMENT WITH THE ASSOCIATION OPERATING		
12.4		AL TECKNIKON CORNER SM	ITH STREET) IN THE CITY OF DURBAN (KZN) INTO MOORE ROAD, ISHENI, PASS FLAGSTAFF, LUSIKISIKI UP TO PORT ST. JOHNS TAXI		
12.5					
	2206LS3203IY10055754 - DURBAN TO LUSIKISIKI. FROM LONG DISTANCE TAXI RANK (NATAL TECHNIKON CORNER SMITH STREET) IN THE CITY OF DURBAN (KZN) INTO MOORE ROAD JOINING M4, WHICH BECOMES N2, THEN PROCEED WITH R61 UP TO LUSIKISIKI TAXI RANK. RETURN SAME AS PER FORWARD ROUTE. RESTRICTIONS: NO PASSENGERS BE PICKED UP ALONG THE ROUTE ON FORWARD ROUTE. ON RETURN ROUTE NO PASSENGERS BE PICKED UP AFTER CROSSING THE BOARDER OF EASTERN CAPE, PASSENGERS MAY BE ONLY DROPPED OFF.				
12.6	2206LS3203JI10055758 - DURBAN TO FLAGSTAFF FROM LONG DISTANCE TAXI RANK (NATAL TECHNIKOI BECOMING N2, PROCEEDING WITH R61, TURN LEFT AT		N THE CITY OF DURBAN (KZN), INTO MOORE ROAD, JOINING M4, AFF, AND RETURN USING THE SAME ROUTE		
12.7			IN THE CITY OF DURBAN (KZN) INTO MOORE ROAD, JOINING M4, RERE, UMTATA, PASS ENGCOBO UP TO QUEENSTOWN.RETURN		
12.8	2206LS3204KM10055764 - 6. DURBAN TO KING WILLIAM	STOWN.			
	BECOMING N2, PROCEED WITH R61, TURN RIGHT AT M ENTER KING WILLIAMS TOWN APPROVED TAXI RANK.		N THE CITY OF DURBAN (KZN) INTO MOORE ROAD, JOINING M4, F. UMTATA, BUTTERWORTH, KEI RIVER, TURN RIGHT PASS KOMGA,		
	RETURN ROUTE SAME AS PER FORWARD ROUTE.				

		transport Department: Transport Province of KwaZulu-Natal		GAZETTE LGKZNG35-2023-NOV REGION: ALL
1)	Application Num	ber: APP0166478	2)	Gazette Number: LGKZNG35-2023-NOV
3)	Applicant: TS MN ID NO. 580306548 Association: NQI		4)	Applicant Address: P.O BOX 436 NQUTHU 3135
5)	Existing Licence ID NO. NOT APPL	Holder: NOT APPLICABLE ICABLE	6)	Existing Licence Holder Address: NOT APPLICABLE
7)	Type of application	on: NEW OPERATING LICENCE	8)	Operating Licence Number: LGKZN0203000313
9)	Vehicle Type: MII	DIBUS	10)	1 X 22 (SEATED) + 0 (STANDING)
11)	Region: UMZINY/	ATHI	-	
12.1	 2207GY2207GY00050419 - CONDITIONS/RESTRICTIONS PASSENGERS MAY BE PICKED UP AND / OR SET DOWN ONLY DESIGNATED TAXI RANKS OR TAXI STOPS, WHICH SHALL EXCLUDE BUS STOPS. ON THE INBOUND TRIP TO DURBAN, PIETERMARITZBURG, EMPANGENI, NEWCASTLE, VRYHEID, DUNDEE, LADYSMITH, AND JOHANNESBURG NC PASSENGERS MAY BE PICKED UP ON ROUTE FROM LEAVING THE MAGISTERIAL OF NOUTHU UNTIL REACHING THE DESTINATION RANK. ON THE RETURN TRIP TO NQUTHU, NO PASSENGERS MAY BE SET DOWN UNTIL REACHING THE MAGISTERIAL DISTRICT OF NQUTHU. ENTRY OR RANKING ON PRIVATE PROPERTY IS NOT PERMITTED WITHOUT THE WRITTENPERMISSION OF THE LANDLORD, A COPY OF WHICH MUST BE SUPPLIED TO THE BOARD BEFORE UPLIFTING THE OPERATING LICENCE WITHOUT HAVING ENTERED INTO AN AGREEMENT WITH THE OTHER OPERATORS ON A COMMON ROUTE, AS CONTEMPLATED BY SECTION 88 OF ACT 22 OF 2000, PICKING UP OR SETTING DOWN OF PASSENGERS ON SUCH ROUTE IS NOT PERMITTED. A COPY OF SUCH AGREEMENT MID BE SUPPLIED TO THE BOARD. A TRANKS, WHETHER ON-STREET OR OFF-STREET, ONLY THE TAXIS THAT CAN BE ACCOMMODATED IN THE DEMARCATED AREA MAY OCCUP THE RANK, EXCESS VEHICLES MUST HOLD ELSEWHERE AT DESIGNATED HOLDING ARREARS. RANKS, WHETHER ON-STREET OR OFF-STREET, ONLY THE TAXIS THAT CAN BE ACCOMMODATED IN THE DEMARCATED AREA MAY OCCUP THE RANK, EXCESS VEHICLES MUST HOLD ELSEWHERE AT DESIGNATED HOLDING ARREARS. RANKS, WHETHER ONS AND CITIES AND IN PARTICULAR IN RESPECT OF INTER-PROVINCIAL DESTINATIONS. THE VEHICLE MUST BE COVERED BY MOTOR VEHICLE INSURANCE AS WELL AS PERSONAL LIABILITY INSURANCE. THE VEHICLE MUST BE COVERED BY MOTOR VEHICLE INSURANCE AS WELL AS PERSONAL LIABILITY INSURANCE. THE VEHICLE MUST BE COVERED BY MOTOR VEHICLE INSURANCE AS WELL AS PERSONAL LIABILITY INSURANCE. THE VEHICLE MUST BE OROPERTION OF HE ROUTE IS SUBJECT TO THE CONDITION THAT HAS BEEN APPROVED AND ALLOCATED IN GOOD FAITH AND SUCH ROUTE WILL B			STLE, VRYHEID, DUNDEË, LADYSMITH, AND JOHANNESBURG NO F NQUTHU UNTIL REACHING THE DESTINATION RANK. REACHING THE MAGISTERIAL DISTRICT OF NQUTHU. WRITTENPERMISSION OF THE LANDLORD, A COPY OF WHICH IS ON A COMMON ROUTE, AS CONTEMPLATED BY SECTION 88 (2) I ROUTE IS NOT PERMITTED. A COPY OF SUCH AGREEMENT MUST BE ACCOMMODATED IN THE DEMARCATED AREA MAY OCCUPY 3 ARREARS. ING, IN RESPECT OF ALL RANKS IN MUNICIPAL ARREARS, IN FR-PROVINCIAL DESTINATIONS. PERSONAL LIABILITY INSURANCE. IE CONDITION THAT HAS BEEN APPROVED AND ALLOCATED IN FROUTE OR PORTION THEREOF WILL, OR HAS CAUSED CONFLICT ON SUPPLIED TO THE BOARD, OR AS A RESULT OF AN ERROR. IN OR CORRECTION.
12.2	2207GY2207GY00 PASSENGERS EN		N THE PROVI	NCE OF KZN ONLY. NO PICKING UP OR SETTING DOWN OF
12.3	2207GY2206KU10047656 - NQUTU TO DURBAN FROM NQUTHU TAXI RANK INTO AND ALONG R68 TO BABANANGO, RIGHT INTO R34,PASSING THROUGH MELMOTH, RIGHT INTO R66 PASSING THROUGH ESHOWE, PROCEED ALONG R66,RIGHT INTO R102 TO NGINGINDLOVU AND PROCEED TO STANGER ALONG R102,PASSING THROUGH STANGER AND TO N2,RIGHT INTO R102/NIZ AND PROCEED DIRECT TO DURBAN INTO R102 INTO UMNOENI ROAD (R102) SETTING DOWN AT D URBAN STATION AND PROCEED ALONG UMNGENI ROAD INTO SOLDIERS WAY, RIGHT INTO LEOPOLD STREET, LEFT INTO MARKET STREET,RIGHT INTO SINITH STREET,RIGHT INTO WARWICK AVENUE, INTO UNIVERSITY AVENUE TAXI RANK AND RETURN ALONG WARWICK AVENUE, RIGHT INTO ALIOE STREET, LEFT INTO ALBERT STREET,RIGHT INTO UNOENI ROAD AND RETURN TO NQUTHU ALONG THE FORWARD ROUTE IN REVERSE.			
12.4	FROM NQUTHU T	O ALLEN STREET AT THE LAST ROBOT TURN LEFT AN) BLOOD RIVE ND RIGHT TO	ER,INTO R34(P41),INTO R37,LEFT INTO N11 AND PROCEED TO NEWCASTLE TAXI RANK RETURN TO NQUTHU ALONG THE
12.5	FROM NQUTHU T	047669 - NQUTHU TO EMONDLO O EMONDLO TAXI RANK ALONG P54,TURN OFF AT M/ JRN ALONG THE FORWARD ROUTE IN REVERSE.	ASONDO CRO	DSSING WHICH BECOMES R9 PICKING UP AND DROPPING OFF EN
12.6	FROM NQUTHU IN BECOMES R14 AN	ND PROCEED TO JUNCTION OF VRYHEID AND MELMO	OTH ROADS V	BECOMES R9,PROCEED ALONG MONDLO/GOBINSIMBI WHICH VHICH BECOMES R43 AND PROCEED TO UTRECHT STREET IN K AND RETURN ALONG THE FORWARD ROUTE IN REVERSE.
12.7	FROM NQUTHU T	047677 - NQUTHU TO NKANDLA AXI RANK INTO AND ALONG R68 TO FORT LOUIS,INT OUTE IN REVERSE.	D AND ALONG	6 P50-3 STRAIGHT TO NKANDLA TAXI RANK AND RETURN ALONG
12.8	FROM NQUTHU T			INI ALONG R66 AT KWALINI TURN LEFT INTO AND ALONG NK AND RETURN THE FORWARD ROUTE IN REVERSE.

		transport Department: Transport Province of KwaZulu-Natal		GAZETTE LGKZNG35-2023-NOV REGION: ALL
1)	Application Nur	nber: APP0166543	2)	Gazette Number: LGKZNG35-2023-NOV
3)	Applicant: SM S ID NO. 63061653 Association: DU		4)	Applicant Address: P O BOX 1264 DUNDEE
5)	Existing Licence ID NO. NOT APP	e Holder: NOT APPLICABLE PLICABLE	6)	3000 Existing Licence Holder Address: NOT APPLICABLE
7) 9) 11)	Type of applicat Vehicle Type: M Region: UMZIN		8) 10)	Operating Licence Number: LGKZN0203000560 1 X 15 (SEATED) + 0 (STANDING)
12.1	21004P2100BF10	0047597 - DUNDEE TO NQUTU		
	PROCEED ALON ACROSS P54 IN REVERSE. CONDITIONS / R THE PICKING UF BETWEEN DUNI THE ROUTE MA	IG VICTORIA STREET (R68), FOLLOW R68/R33, " TO P36/2, PROCEED ALONG P36/2 TURN LEFT II ESTRICTIONS P AND SETTING DOWN OF PASSENGERS ON TH DEE TAXI ASSOCIATION AND NQUTHU TAXI ASS V ONLY BE ALLOCATED TO THOSE MEMBERS A	TURN RIGHT INTO R6 NTO NQUTU TAXI RAI HIS ROUTE MUST BE 0 SOCIATION DATED 20	ITH STREET, TURN RIGHT INTO VICTORIA STREET (R68), 8 FOLLOW R68 TO NOUTHU, TURN RIGHT AT NOUTHU (R68/P54), NK, OFFLOAD, LOAD AND ALONG THE FORWARD ROUTE IN CONDUCTED STRICTLY AND IN ACCORDANCE WITH AGREEMENT 06. 01. 03. IGH SPECIFICALLY APPLICATION HAVE BEEN MADE AND
12.2	APPROVED BY	THE BOARD. 0047599 - DUNDEE TO ANNIEVILLE		
12.3	PROCEED ALON TURN RIGHT IN PROCEED ALON CONDITIONS: N ALTERNATIVE 2 FROM DUNDEE PROCEED ALON STREET, PROCE ANNIEVILLE, KW	TAXI RANK TURN RIGHT INTO SMITH STREET, I IG VICTORIA STREET (R68), TURN RIGHT INTO IG R621 PROCEED ALONG R621 TO HATTINGSF IG P38 TO ANNIEVILLE, KWAMDAKANE TAXI RA O PICK UP ALLOWED AT ANNIVILLE AS PER THI TAXI RANK TURN RIGHT INTO SMITH STREET, I IG VICTORIA STREET (R68), TURN LEFT INTO B	KARL LANDMAN STRI PRUIT, FOLLOW R621 NK, OFFLOAD, LOAD E INSTRUCTION OF D PROCEED ALONG SM ROWNING STREET, PRO RGYLL STREET, PRO	ITH STREET, TURN RIGHT INTO VICTORIA STREET (R68), ROCEED ALONG BROWNING STREET, TURN RIGHT INTO UNION ICEED ALONG ARGYLL STREET TO P272 FOLLOW P272 TO
	(R68), PROCEEL FOLLOW R68, TI INTO N11, FOLL- FOLLOW R34 TC INTO N3, FOLLO (R21/MET43), PF WITH N3, TO N1 RETURN ALONG ALTERNATIVE F) ALONG VICTORIA STREET (R68), TURN RIGHT URN RIGHT INTO R621, FOLLOW TO N11 TO HA' OW N11 TO NEWCASTLE, PROCEED THOUGH N) VREDE, FOLLOW R34 TO CORNELIA (R103), F W N3 TO HEIDELBERG, PROCEED AND ALONG ROCEED TO BOKSBURG/VOSLOORUS TAXI RAN 7 OFF RAMP INTO OLIVIER ROAD (M53), PROCE THE FORWARD ROUTE IN REVERSE. ROM DUNDEE TAXI RANK PROCEED AS PER RI	INTO KARL LANDMA ITTINGSPRUIT, FOLLC IEWCASTLE TURN LE OLLOW R103, FOLLO N3 TO VOSLOORUS, IK PROCEED ALONG EED WITH M53 TO GE OUTE 14.1 ABOVE UP	CEED ALONG SMITH STREET, TURN RIGHT INTO VICTORIA STREET N STREET, PROCEED ALONG KARL LANDMAN STREET (R68), W R621 TO DANNHAUSER, FOLLOW R621 TO N11, TURN RIGHT FT INTO R34 TOWARD (MEMEL), PROCEED ALONG R34 TO MEMEL, W R103 TO VILLIERS, PROCEED ALONG R103 AND TURN RIGHT PROCEED WITH N3 OFF RAMP INTO BARRY MARAIS ROAD BARRY MARAIS ROAD (R21/MET 43) ON RAMP, INTO N3, PROCEED RMISTON RAILWAY STATION TAXI RANK, OFFLOAD, LOAD AND TO NEWCASTLE. BYPASS NEWCASTLE AND PROCEED ALONG N11
	TO VOLKSRUS STREET, TURN STANDERTON (I TURN LEFT INTO PAST BALFOUR PROCEED WITH BARRY MARAIS EAST), PROCEE	INTO LAINGSNEK STREET, PROCEED ALONG L RIGHT INTO DAN PIENAAR, STREET (R543), PRO BOTHA STREET), PROCEED ALONG BOTHA STR D KROG STREET, PROCEED ALONG KROG STR FOLLOW R23 TO HEIDELBERG, AT HEIDELBEF IN 30 FF RAMP INTO BARRY MARAIS ROAD (R2 ROAD (R21/MET 43), ONRAMP INTO N3, PROCE	AINGSNEK STREET, 7 DCEED ALONG DAN F REET, TURN LEFT INT EET, EXIT STANDERT RG TURN RIGHT INTO 1/MET43), PROCEED ED WITH N3 TO N17 I 53), PROCEED WITH I	TURN LEFT INTO JOUBERT STREET, PROCEED ALONG JOUBERT IENAAR STREET, TURN RIGHT INTO R23, FOLLOW R23 TO O LOMBAARD STREET, PROCEED ALONG LOMBAARD STREET, ON ON R23, FOLLOW R23 PAST GREYLINGSTAD, FOLLOW R23 N3 TOWARDS JOHANNESBURG, FOLLOW N3 TO VOSLOORUS, TO BOKSBURG/VOKSLOORUS TAXI RANK, PROCEED ALONG NTERCHANGE, PROCEED WITH N3 RIGHT TO GERMISTON (N17 M53 TO GERMISTON RAILWAY STATION TAXI RANK, OFFLOAD,
12.4	21004P21003Q1	0047348 - DUNDEE TO POMEROY (VIA HELPME	KAAR)	
	PROCEED ALON R33 TO POMERO	IG VICTORIA STREET, LEFT INTO WILSON STRE	EET (R33), PROCEED	ITH STREET, TURN RIGHT INTO VICTORIA STREET (R68), ALONG WILSON STREET, FOLLOW R33 TO HELPMEKAAR, FOLLOW E STREET, TURN LEFT INTO POMEROY TAXI RANK AND RETURN
12.5		0047349 - DUNDEE TO DANNHAUSER		
	PROCEED ALON R621, PROCEED	IG VICTORIA STREET (R68), TURN INTO KARL L ALONG R621 TO HATTINGSPRUIT, FOLLOW R6	ANDMAN, PROCEED	ITH STREET, TURN RIGHT INTO VICTORIA STREET (R68), ALONG KARL LANDMAN STREET, FOLLOW R68 TURN RIGHT INTO , ACROSS THE BRIDGE INTO DANNHAUSER, TURN LEFT INTO MAIN RN ALONG THE FORWARD ROUTE IN REVERSE.
12.6	- (-)	0047594 - DUNDEE TO LADYSMITH		
	PROCEED ALON R614, PROCEED N11 STRAIGHT RIGHT INTO ILLI CROWSHAW RC	IG VICTORIA STREET (R68), TURN RIGHT INTO) ALONG R614, TURN LEFT INTO R602, PROCEE TO NEWCASTLE ROAD, PROCEED ALONG NEW NG STREET TAXI RANK, OFFLOAD ONLY. PROC	KARL LANDMAN STRI D ALONG R602, TURI CASTLE ROAD, TURN CEED ALONG ILLING S RAIGHT INTO LYELL R	ITH STREET, TURN RIGHT INTO VICTORIA STREET (R68), EET, PROCEED ALONG KARL LANDMAN STREET, TURN LEFT INTO A LEFT INTO N11, FOLLOW N11 TO LADYSMITH, PROCEED ALONG LEFT INTO WILLIS STREET, PROCEED WILLIS STREET, TURN STREET, TURN RIGHT INTO ALFRED STREET, TURN LEFT INTO 0AD, PROCEED ALONG LYELL ROAD, AND TURN LEFT INTO TE IN REVERSE.

		transport	GAZETTE
- Sh		Department:	LGKZNG35-2023-NOV
	NUMBER SAUL	Transport Province of KwaZulu-Nata	REGION: ALL
12.7	21004P2100FF10	047595 - DUNDEE TO SITHEMBILE TO	
			STREET, PROCEED ALONG SMITH STREET, TURN RIGHT INTO VICTORIA STREET (R68),
	PROCEED ALON R614, PROCEED OFFLOAD, LOAD	IG VICTORIA STREET (R68), TURN RIG ALONG R614 INTO GLENCOE, TURN I AND RETURN ALONG THE FORWARI	HT INTO KARL LANDMAN STREET, PROCEED ALONG KARL LANDMAN STREET, TURN LEFT INTO LEFT INTO BIGGAR STREET OR UITHOEK STREET, ACROSS MAIN STREET TO SITHEMBILE,
12.8	21004P2100BF10	0047596 - DUNDEE TO NKANDLA	
	PROCEED ALON	G VICTORIA STREET (R68), FOLLOW	STREET, PROCEED ALONG SMITH STREET, TURN RIGHT INTO VICTORIA STREET (R68), R68/R33, TURN RIGHT INTO R68 FOLLOW R68 TO NQUTHU, TURN RIGHT AT NQUTHU (R68), RIGHT KI RANK, OFFLOAD, LOAD, AND RETURN ALONG THE FORWARD ROUTE IN REVERSE.
12.9	21004P21004Q0	0047605 - DUNDEE TO JOHANNESBUR	G:
	JOHANNESBURG STREET, PROCE STREET, TURN I INTO WANDERE FORWARD ROU	3, TURN RIGHT INTO M2, PROCEED V IED WITH END STREET OFFRAMP INT LEFT INTO COMMISSIONER STREET (I RS STREET, TURN LEFT INTO NOORE TE IN REVERSE. OUTE 2: EROM DUNDEE TAXI RANK P	URN PROCEED AS PER ROUTE ABOVE UP TO N3 AT HEIDELBERG, FOLLOW N3 TO VITH M2 OFFRAMP INTO SIEMERT ROAD (M31), PROCEED WITH SIEMERT ROAD, INTO END O ANDERSON STREET, PROCEED WITH ANDERSON STREET, TURN RIGHT INTO NUGGET 24), TURN RIGHT INTO RISSIK STREET (M9), TURN RIGHT INTO DE VILLIERS STREET, TURN LEFT STREET (JOHANNESBURG RAILWAY TAXI RANK), OFFLOAD, LOAD AND RETURN ALONG THE ROCEED AS PER ROUTE ABOVE UP TO N3 AT HEIDELBERG, AT HEIDELBERG TURN RIGHT INTO
	N3 TOWARDS JO PROCEED WITH COMMISSIONER TURN LEFT INTO REVERSE.	DHANNESBURG, FOLLOW N3 TO JOHA SIEMERT ROAD, INTO END STREET, I STREET (R24), TURN RIGHT INTO RIS D NOORD STREET (JOHANNESBURG F	INNESBURG, TURN RIGHT INTO M2 , PROCEED WITH M2 OFFRAMP INTO SIEMERT ROAD (M31), NTO ANDERSON STREET, TURN RIGHT INTO NUGGET STREET, TURN RIGHT INTO SSIK STREET (M9), TURN RIGHT INTO DE VILLIERS STREET, TURN LEFT WANDERERS STREET, KAILWAY STATION TAXI RANK), OFFLOAD, LOAD AND RETURN ALONG FORWARD ROUTE
12.10	FROM DUNDEE PROCEED ALON PROCEED ALON PROCEED ALON PROCEED TO CO PIETERMARITZE RIGHT INTO JAB	IG VICTORIA STREET (R68), TURN RIG IG R614, TURN LEFT INTO R602, FOLL IG R602, TURN LEFT INTO N11, FOLLC DLENSO, BYPASSING COLENSO, TUR	STREET, PROCEED ALONG SMITH STREET, TURN RIGHT INTO VICTORIA STREET (R68), HT INTO KARL LANDMAN STREET, PROCEED ALONG KARL LANDMAN, TURN LEFT INTO R614, OW R602 TO WASBANK, FOLLOW R602 TO WESSESNEK, FOLLOW R602 TO ELANDSLAAGTE, W N11 TO LADYSMITH, TURN LEFT INTO P32, TURN RIGHT INTO P326, PROCEED TO P544, N LEFT INTO R103, PROCEED TO FRERE, TURN LEFT INTO N3, PROCEED WITH N3 TO SREYTOWN R0AD) INTO CHURCH STREET, TURN LEFT INTO MASUKWANA (EAST STREET), TURN SHT INTO BOSHOFF STREET, TURN LEFT INTO PIET-MARITZ STREET, TURN LEFT INTO PINE
	JABU NDLOVU (I TERMINAL NO1	LOOP) STREET, RIGHT INTO BOSHOF (CHURCH / PINE) (KPC0031), AND RET	EYTOWN ROAD) INTO CHURCH STREET, LEFT INTO MASUKWANA (EAST STREET), RIGHT INTO F STREET, LEFT INTO PIET-MARITZ STREET, LEFT INTO PINE STREET, TO CHURCH STREET URN INTO CHURCH STREET, LEFT INTO WEST STREET, RIGHT INTO BERG STREET, RIGHT INTO IG OLD GREYTOWN ROAD AND PROCEED ALONG THE REMAINDER OF THE FORWARD ROUTE IN
12.11	2207BP2207BP0	0050962 - DUNDEE TO PEACEVALE/FC	RESTDALE
	RIGHT INTO HA. WITH HAJEE JAI COMMERCIAL S ALONG VICTORI	IEE JAMAL STREET, PROCEED ALONO MAL STREET INTO FORESTDALE, OFF TREET STRAIGHT INTO WILSON STRE A STREET (R68), AND TURN LEFT INT	
12.12	FROM DUNDEE INTO BROWNING RIGHT INTO UNI PROCEED ALON	3 STREET, AND PROCEED ALONG BR ON STREET, PROCEED ALONG UNION IG KARL LANDMAN STREET, TURN LE	ORESTDALE STREET, PROCEED ALONG SMITH STREET, TURN LEFT INTO VICTORIA STREET (R68), TURN LEFT DWNING STREET STRAIGHT INTO MPATI ROAD, OFFLOAD, LOAD. FROM MPATI ROAD TURN I STREET, TURN LEFT INTO KARL LANDMAN STREET TO PICK N PAY CENTRE, OFFLOAD, LOAD. FT INTO BEACONSFIELD STREET TO SPAR, OFFLOAD, LOAD.
12.13		0050582 - DUNDEE TO EMPANGENI	
	PROCEED ALON BABANANGO, FO EMPANGENI (R3	IG VICTORIA STREET (R68), FOLLOW DLLOW R68 UP TO R34, TURN RIGHT I	STREET, PROCEED ALONG SMITH STREET, TURN RIGHT INTO VICTORIA STREET (R68), R68/R33, TURN RIGHT INTO R68, FOLLOW R68 TO NQUTHU, PROCEED ALONG R68 TO NTO R34, FOLLOW R34 TO MELMOTH, FOLLOW R34 TO NKWALENI, TURN LEFT TOWARDS SENI, STRAIGHT INTO MAIN ROAD, TURN RIGHT INTO WEIGHTMAN STREET TAXI RANK, PROUTE IN REVERSE.
	ALONG VICTORI (R34), INTO R66 FOLLOW R34 TC	A STREET (R68), FOLLOW R68/R33 TC , AND PROCEED TO ULUNDI TAXI RAN NKWALENI, TURN LEFT TOWARDS E	STREET, PROCEED ALONG SMITH STREET, TURN LEFT INTO VICTORIA STREET (R68), PROCEED VRYHEID, TURN RIGHT INTO VRYHEID BYPASS (R34) PROCEED ALONG R34 TOWARDS ULUNDI IK, OFFLOAD ONLY. FROM ULUNDI TAXI RANK RETURN TO R34, FOLLOW R34 TO MELMOTH, MPANGENI (R34), PROCEED ALONG R34 TO EMPANGENI STRAIGHT INTO MAIN ROAD, TURN AD, LOAD AND RETURN ALONG THE FORWARD ROUTE IN REVERSE.

×	×			
		transport		GAZETTE
- QZ		Department:		LGKZNG35-2023-NOV
		Transport	_	REGION: ALL
	Statistical Statis	Province of KwaZulu-Nata	1	REGION. ALL
12.14	2202DH21004R1	0050923 - DUNDEE TO DURBAN ALTEF	RNATIVE ROUTE	
	MAIN ROAD (M3 MAIN ROAD M31 INTO J. S. MARV DUTCH ROAD (M (M4) TURN LEFT LOAD AND RETU ALTERNATIVE F FROM DUNDEE GREYTOWN, PR GREYTOWN RO	1), TURN RIGHT INTO MOODLE STREE I, PROCEED WITH OLD MAIN ROAD, TI VICK HIGHWAY (M13), PROCEED WITH M13), PROCEED WITH OLD DUTCH ROW INTO ALBERT STREET, THEN UMGEN JRN AS PER RETURN ROUTE BELOW, ROUTE TAXI RANK FOLLOW THE SAME ROUT IOCEED TO NEW HANOVER, AND PRO AD TO ONRAMP TO N3, PROCEED WIT	IE N3, PROCEED WITH N3 TO CATO RIDGE, ALONN T PINETOWN, AND OFFLOAD ONLY. PROCEED WI IVRN RIGHT INTO STAPPLETON ROAD (M5) PROCE J, S. MARWICK HIGHWAY (M13) ONRAMP, INTO N AD STRAIGHT INTO ALICE STREET, OFFLOAD ONL I ROAD, TURN LEFT INTO CRABBLE STREET, TUR AND THE REMAINDER OF THE FORWARD ROUTE E UP TO POMEROY, PROCEED TO TUGELA FERR CEED TO PIETERMARITZBURG, ENTERING ALONG W N3, BYPASS CATO RIDGE, PROCEED ALONG N: H N3, BYPASS CATO RIDGE, PROCEED ALONG N:	ITH MOODLE STREET, TURN RIGHT INTO OLD EED WITH STAPPLETON ROAD (M6), TURN LEFT 3, PROCEED WITH N3 OFFRAMP INTO OLD Y AT YMCA. PROCEED WITH ALICE STREET IN LEFT INTO OSBORNE STREET, OFFLOAD AND IN REVERSE. Y, PROCEED TO KEATS DRIFT, PROCEED TO 3 NEW GREYTOWN ROAD, PROCEED WITH NEW 3 OFF RAMP INTO M13, LEFT INTO OLD MAIN
	STREET, TURN I STAPPLETON R N3 OFFRAMP IN WITH ALICE STF OSBORNE STRE ROUTE IN REVE CONDITIONS/RE PERMITTED ON RETURN ROUTE	RIGHT INTO OLD MAID ROAD (M31), PT OAD (M5), TURN LEFT INTO J. S. MARW TO OLD DUTCH ROAD (M13), PROCEE REET (M4) TURN LEFT INTO ALBERT S' ETT OO SBORNE TAXI RANK, OFFLO/ RSE. STRICTIONS NO PICKING UP OF PASS THE RETURN JOURNEY BETWEEN DL E ROM DURBAN TO DUNDEE FROM O ET, CANONGATE ROAD, INTO THE WE	ROCEED WITH OLD MAIN ROAD M31, TURN RIGHT VICK HIGHWAY (M13), PROCEED WITH J. S. MARW D WITH OLD DUTCH ROAD STRAIGHT INTO ALICE TREET, THEN INTO UMGENI ROAD, TURN LEFT IN D AND LOAD AND RETURN AS PER RETURN ROU SENGERS IS ALLOWED ON THE FORWARD JOURN	INTO STAPPLETON ROAD (M5) PROCEED WITH //CK HIGHWAY (M13), INTO N3, PROCEED WITH //CK HIGHWAY (M13), INTO N3, PROCEED WITH IS TREET, OFFLOAD ONLY AT YMCA. PROCEED TO CRABBLE STREET, TURN LEFT INTO ITE AND THE REMAINDER OF THE FORWARD NEY, NO SETTING DOWN OF PASSENGERS IS JE JOIN EPSON ROAD, UMGENI ROAD INTO
12.15	2207BP2207BP0	0050946 - DUNDEE TO SIBONGILE TOV	VNSHIP	
	VICTORIA STRE	TAXI RANK TURN RIGHT INTO SMITH S ET (R68), TURN LEFT INTO CONRHILL LONG THE FORWARD ROUTE IN REVE	STREET, PROCEED ALONG SMITH STREET, PROC STREET, AND PROCEED ALONG CORNHILL STRE RSE.	EED ALONG SMITH STREET, TURN RIGHT INTO ET STRAIGHT INTO SIBONGILE. OFFLOAD, LOAD
12.16	2207BP2207BP0	0050947 - DUNDEE TO RORKE'S DRIFT	(VIA BON DOU/DE WAAL).	
	PROCEED ALON	IG VICTORIA STREET (R68), TURN LEF	STREET, PROCEED ALONG SMITH STREET, TURN T INTO WILSON STREET (R33), PROCEED ALONG RORKE DRIFT, SHIYANE MISSION, OFF LOAD, LO/	WILSON STREET, FOLLOW R33, TURN LEFT
12.17	2207BP2207BP0	0050948 - DUNDEE TO WASBANK		
	ALONG VICTOR	IA STREET (R68), FOLLOW P33-2, PRO	T, PROCEED ALONG SMITH STREET, TURN RIGHT CEED ALONG P33-2 TO WASBANK, PROCEED ALC NG THE FORWARD ROUTE IN REVERSE.	T INTO VICTORIA STREET (R68), PROCEED DNG P33-2, TURN LEFT INTO STATION STREET,
12.18	2207BP2207BP0	0050950 - DUNDEE TO VRYHEID		
	WITH R68/33 BE RANK, OFFLOAD CRESCENT, TUP CRESCENT, PRO	COMING R33, PROCEED WITH R33(P3) O ONLY. FROM VRYHEID TAXI RANK TU RN LEFT INTO RAILWAY STATION TAXI	STREET, PROCEED ALONG SMITH STREET, TURN 4-3) TO VRYHEID TOWN STRAIGHT INTO CHURCH IRN LEFT INTO CHURCH STREET, PROCEED ALO RANK, AND OFFLOAD ONLY. FROM RAILWAY STA RIGHT INTO VRYHEID TAXI RANK, LOAD ONLY AN WARD ROUTE IN REVERSE	STREET, TURN RIGHT INTO VRYHEID TAXI NG CHURCH STREET STRAIGHT INTO STRETCH ATION TAXI RANK TURN RIGHT INTO STRECH
12.19	2207BP2207BP0	0050958 - DUNDEE TO DUNDEE HOSP	TAL	
	VICTORIA STRE	TAXI RANK TURN RIGHT INTO SMITH S ET (R68), TURN LEFT INTO CORPORA RD ROUTE IN REVERSE.	STREET, PROCEED ALONG SMITH STREET, PROC FION STREET, PROCEED STRAIGHT INTO DUNDER	EED ALONG SMITH STREET, TURN RIGHT INTO E HOSPITAL, OFFLOAD, LOAD AND RETURN
12.20	2207BP2207BP0	0050960 - DUNDEE TO STRATHMORE	PARK	
			STREET, PROCEED ALONG SMITH STREET, TURN ID RETURN ALONG FORWARD ROUTE IN REVERS	
12.21		0047346 - DUNDEE TO NEWCASTLE	-	
	PROCEED ALON INTO R621 PRO TO NEWCASTLE	NG VICTORIA STREET (R68), TURN RIG CEED ALONG R621 TO HATTINGSPRUI E OFF RAMP, LEFT TO NEWCASTLE (A	STREET, PROCEED ALONG SMITH STREET, TURN HT INTO KARL LANDMAN STREET, PROCEED ALC T, FOLLOW R621 TO DANNHAUSER, FOLLOW R62 LLEN STREET), PROCEED ALONG ALLEN STREET ITO NEWCASTLE TAXI RANK, OFFLOAD, LOAD AN	ONG KARL LANDMAN, FOLLOW R68 TÜRN RIGHT 1 TO N11, TURN RIGHT INTO N11, FOLLOW N11 TURN LEFT INTO TERMINUS STREET,



transport
Department:
Transport
Province of KwaZulu-Natal

GAZETTE LGKZNG35-2023-NOV REGION: ALL

12.22 21004P21006800047601 - CONDITIONS/RESTRICTIONS

1. PASSENGERS MAY BE PICKED UP AND / OR SET DOWN ONLY DESIGNATED TAXI RANKS OR TAXI STOPS, WHICH SHALL EXCLUDE BUS STOPS.

2. ON THE INBOUND TRIP TO DURBAN, PIETERMARITZBURG, EMPANGENI, GERMISTON, VRYHEID, LADYSMITH, AND JOHANNESBURG NO PASSENGERS MAY BE PICKED UP ENROUTE FROM LEAVING THE MAGISTERIAL OF DUNDEE UNTIL REACHING THE DESTINATION RANK.

3. ON THE RETURN TRIP TO DUNDEE, NO PASSENGERS MAY BE SET DOWN UNTIL REACHING THE MAGISTERIAL DISTRICT OF DUNDEE.

4. ENTRY OR RANKING ON PRIVATE PROPERTY IS NOT PERMITTED WITHOUT THE WRITTEN PERMISSION OF THE LANDLORD, A COPY OF WHICH MUST BE SUPPLIED TO THE BOARD BEFORE UPLIFTING THE OPERATING LICENCE

5. WITHOUT HAVING ENTERED INTO AN AGREEMENT WITH THE OTHER OPERATORS ON A COMMON ROUTE, AS CONTEMPLATED BY SECTION 88 (2) (B) OF ACT 22 OF 2000, PICKING UP OR SETTING DOWN OF PASSENGERS ON SUCH ROUTE IS NOT PERMITTED. A COPY OF SUCH AGREEMENT MUST BE SUPPLIED TO THE BOARD.

6. AT RANKS, WHETHER ON-STREET OR OFF-STREET, ONLY THE TAXIS THAT CAN BE ACCOMMODATED IN THE DEMARCATED AREA MAY OCCUPY THE RANK, EXCESS VEHICLES MUST HOLD ELSEWHERE AT DESIGNATED HOLDING ARREARS.

7. RANK PERMITS OR LETTERS OF AUTHORITY MUST BE PRODUCED WHEN UPLIFTING, IN RESPECT OF ALL RANKS IN MUNICIPAL ARREARS, IN PARTICULAR MAJOR TOWNS AND CITIES AND IN PARTICULAR IN RESPECT OF INTER-PROVINCIAL DESTINATIONS.

8. THE VEHICLE MUST BE COVERED BY MOTOR VEHICLE INSURANCE AS WELL AS PERSONAL LIABILITY INSURANCE.

9. THE ALLOCATION OF ANY ROUTE OR PORTION OF HE ROUTE IS SUBJECT TO THE CONDITION THAT HAS BEEN APPROVED AND ALLOCATED IN GOOD FAITH AND SUCH ROUTE WILL BE INVALID SHOULD IT TRANSPIRE THAT THE ROUTE OR PORTION THEREOF WILL, OR HAS CAUSED CONFLICT DUE TO IT HAVING BEEN APPROVED BASED ON INCORRECT OR FALSE INFORMATION SUPPLIED TO THE BOARD, OR AS A RESULT OF AN ERROR. IN SUCH INSTANCE THE OPERATING LICENCE MUST BE RETURNED TO THE BOARD FOR CORRECTION.

		transport Department: Transport Province of KwaZulu-Natal		GAZETTE LGKZNG35-2023-NOV REGION: ALL
1)	Application Nur	nber: APP0166502	2)	Gazette Number: LGKZNG35-2023-NOV
3)	Applicant: NS M ID NO. 80093056 Association: ES		4)	Applicant Address: P.O BOX 1211 ESTCOURT 3310
5)	Existing Licenc ID NO. NOT APP	e Holder: NOT APPLICABLE LICABLE	6)	Existing Licence Holder Address: NOT APPLICABLE
7)	Type of applicat	tion: NEW OPERATING LICENCE	8)	Operating Licence Number: NOTAVAILABLE
9)	Vehicle Type: M		10)	1 X 15 (SEATED) + 0 (STANDING)
11)	Region: UTHUK	ELA		
12.1	2202EK2202EN0	0050211 - WEMBEZI TO ESCOURT		
	Q. DEPO, FIVE F	ROOM, NKWEZELA, TURN LEFT TO LOCKSLOY, NE	EWLANDS, LOADIN O MARTIN ROAD, H	AND WEMBEZI RANK, INTO LONGHOMES, MAHHASHINI, KHWEZI, V. G AND OFFLOADING AND TURN INTO C SECTION LOADING AND IELLET ROAD, CONNOR STREET AND TURN LEFT INTO ALEXANDRA DRWARD ROUTE IN REVERSE.
	ALTERNATIVE F	ROUTE		
	ALEXANDRA ST	REET INTO TAXI RANK. OFFLOADING, LOADING A		BERT STREET, PHILLIP STREET, AND TURN RIGHT INTO FORWARD ROUTE IN REVERSE.
	SETTING DOWN	I AND PICKING UP PASSENGERS:		
	1. BACON FACTORY ROAD R103 INTO CONNOR STREET INTO ALEXANDRA STREET INTO TAXI RANK. 2. NARROWTEX INTO LOSKOP ROAD. 3. MASONITE INTO BROOMCLIFFE ROAD. 4. MASONITE INTO BANK ROAD. 5. MOSAIC INTO BANK ROAD.			
12.2		0050199 - HLATHIKHULU TO MOOI RIVER		
	ROUTE IN REVE	RSE.		MOOI RIVER TAXI RANK AND RETURN ALONG THE FORWARD
12.3	2202EN2202EN0 PASSENGERS E		NK TO POINT WITHI	N THE PROVINCE KZN ONLY. NO PICKING OR SETTING DOWN OF
12.4	2202EN2202EN00050181 - CORNFIELDS TO ESCOURT FROM APPROVED TAXI RANK IN CORNFIELDS ALONG D489 LEFT INTO R74, LEFT INTO R103, INTO LORNE STREET, INTO HARDING STREET, INTO ALEXANDRA STREET TO APPROVED TAXI RANK IN ALEXANDRA STREET AND RETURN ALONG THE FORWARD ROUTE IN REVERSE (SUBJECT TO RESTRICTION NUMBER 5, PICKING UP AND SETTING DOWN ENROUTE).			
	APPROVED TAX SETTING DOWN 1. BACON FACT 2. NARROWTEX 3. MASONITE IN	ED TAXI RANK IN FRERE, TURN RIGHT INTO R103 I RANK IN ALEXANDRA STREET AND RETURN ALI I AND PICKING UP PASSENGERS. ORY ROAD R103 INTO CONNOR STREET INTO ALI INTO LOSKOP ROAD. TO BROOMCLIFFE ROAD. TO BANK ROAD.	ONG FORWARD RC	
12.5	FROM APPROVI PROCEED ALON ROAD, RICHMO	IG P29 OFFLOADING, PASS SHAYAMOYA, NEWLA	NDS, LOCKSLOY, V	DADING TOWARDS ESCOURT PASS UMTSHEZI HIGH SCHOOL, WEMBEZI TOWNSHIP ALONG P29 INTO MARTIN ROAD, HELLET VTO TAXI RANK OFFLOAD AND LOAD AND RETURN ALONG
	ALTERNATIVE F	OUTE HARRY MILLER ROAD, ALBERT STREET, INTO PH	HILLIP STREET ANI	D ALONG ALEXANDRA STREET. INTO TAXI RANK
12.6	2202EN2202EN0 FROM APPROVI	0050183 - ESTCOURT TO MABHALONINI ED TAXI RANK IN MABHALONINI, INTO AND ALONO	G R103, INTO DRUM	MOND ROAD, LEFT INTO ALBERT STREET, RIGHT INTO PHILLIP
12.7	2202EN2202EN0 FROM APPROVI	00050184 - ESIGODLWENI TO ESTCOURT	AND ALONG R103,	INTO LORNE STREET, INTO HARDING STREET, INTO ALEXANDRA
12.8		0050197 - GCINUSIZI TO ESCOURT		
	SCHOOL, PROC			ND OFFLOADING TOWARDS ESCOURT PASS MTSHEZI HIGH NNOR STREET, LEFT INTO ALEXANDRA STREET, INTO TAXI RANK
	ALTERNATIVE F	ROUTE.		
		INTO HARRY MILLER ROAD, RIGHT INTO SUBWA ANK AND RETURN ALONG FORWARD ROTE IN RE		TO ALBERT STREET, LEFT INTO PHILLIP STREET INTO ALEXANDRA
	SETTING DOWN	AND PICKING UP PASSENGERS:		
	2. NARROWTEX	ORY ROAD R103 INTO CONNOR STREET INTO AL INTO LOSKOP ROAD; TO BROOMCLIFFE ROAD; BANK ROAD.	EXANDRA STREET	INTO TAXI RANK.

		transport Department: Transport Province of KwaZulu-Nata	I	GAZETTE LGKZNG35-2023-NOV REGION: ALL
12.9	2202EN2202EN0	0050198 - HLATHIKHULU TO ESCOURT		
	POLICE STATIO	N, TURN TO P29 LOADING ALONG THE	21326, INTO P391, ALONG D1240, PROCEED ALO ROUTE UP DUTCH GOODHOME, OFFLOADING C T INTO ALEXANDRA STREET INTO TAXI RANK ES	
	FROM APPROVE	ED TAXI RANK IN HLATHIKHULU P170, REET RANK ESCOURT, DIRECT AND R	NTO R103, INTO DRUMMOND ROAD, INTO ALBEF ETURN .	RT STREET INTO HARDING STREET, INTO
	FROM APPROVE ALONG ALEXAN	ED TAXI RANK IN HLATHIKHULU P171 I IDRA STREET INTO TAXI RANK ESCOU	NTO R103, INTO P29, HARRY MILLER ROAD, SUB RT AND RETURN.	WAY ROAD, ALBERT STREET, PHILLIP STREET,
			28 JOIN P379, PASSING KWADLAMINI, KWANDAE 9 STREET, ALEXANDRA STREET, INTO TAXI RANI	
	SETTING DOWN	AND PICKING UP PASSENGERS:		
	2. NARROWTEX 3. MASONITE IN	INTO LOSKOP ROAD; TO BROOMCLIFFE ROAD; TO BANK ROAD; AND	ET INTO ALEXANDRA STREET INTO TAXI RANK.	
12.10		00050201 - ESCOURT HOSTEL TO ESCO	DURT	
	DRUMMOND RC		T, RIGHT INTO HARDING STREET, LEFT INTO ALI R103, LEFT INTO KEMPS ROAD AND PROCEED T	BERT STREET, INTO EXTENSION ROAD, INTO O THE HOSTEL TAXI RANK AND RETURN ALONG
12.11	FROM APPROVE NTABAMHLOPH	E ROAD, OFFLOADING ONLY, PASS SH	I 379 LOADING AND OFFLOADING INTO EMTSHEZI AYAMOYA, NEWLANDS, LOCKSLOY AND WEMBB D ALEXANDRA STREET INTO TAXI RANK AND RE	EZI, INTO MARTIN ROAD, HELLET ROAD,
		HARRY MILLER ROAD, SUBWAY ROAI OADING AND RETURN.	D, ALBERT STREET, PHILLIP STREET, ALONG ALE	EXANDRA STREET INTO TAXI RANK
		HARRY MILLER ROAD, SUBWAY ROAI OADING AND RETURN.), ALBERT STREET, PHILLIP STREET, ALONG ALE	EXANDRA STREET INTO TAXI RANK
12.12	FROM MHUBHE AND TURN RIGH TURN LEFT INTO FROM MHUBHE	IT INTO P29 NTABAMHLOPHE ROAD, C O ALEXANDRA STREET INTO TAXI RAN NI ALONG P17, DALTON, LOADING ANI	D OFFLOADING ALONG THE WAY. PASS GREYS FFLOADING, INTO MARTIN ROAD, HELLET ROAD K AND RETURN ALONG THE FORWARD ROUTE I OFFLOADING ALONG THE WAY, PASS GREYST TREET, AND TURN LEFT INTO ALEXANDRA STR	D, RICHMOND ROAD, CONNOR STREET, AND N REVERSE. ONE, BLUE HAZE, INTO P29 NTABAMHLOPHE
		HARRY MILLER ROAD, RIGHT INTO SU HE TAXI RANK AND RETURN.	IBWAY ROAD, RIGHT INTO ALBERT STREET, LEF	T INTO PHILLIP STREET, INTO ALEXANDRA
	FROM P29. INTO AND RETURN.) HARY MILLER ROAD, INTO SUBWAY I	ROAD, INTO ALBERT STREET INTO PHILLIPS STRI	EET INTO ALEXANDRA STREET INTO TAXI RANK
12.13	2202EN2202EN0	00050205 - MDWEBU TO ESCOURT		
	LOCHSLOY, WE AND RETURN A	MBEZI, INTO MARTIN ROAD, HELLET R LONG THE FORWARD IN REVERSE.	LONG D1382, LEFT INTO P29, PASS EMTSHEZI H OAD, RICHMOND ROAD, CONNOR STREET, LEFT	
12.14	2202EN2202EN0	00050206 - PHAPHAKHULU TO ESCOUR	Т	
	LOADING AND C	OFFLOADING AND TURN RIGHT INTO R	SAGITTARIUS AVENUE, PHAPHAKHULU INTO R 74, INTO R103, INTO LORNE STREET, INTO HARD NG, LOADING AND RETURN ALONG THE FORWA	
12.15	2202EN2202EN0	00050207 - SHAYAMOYA TO ESCOURT.		
	LOADING AND C	OFFLOADING, PASS SHAYAMOYA, NEV	VLANDS, LOCHSLOY, WEMBEZI, OFFLOADING OF ROAD, CONNOR STREET, INTO ALEXANDRA STR	
	ALTERNATIVE R	ROUTE		
		HARRY MILLER ROAD, SUBWAY ROAD THE FORWARD ROUTE IN REVERSE.	D, ALBERT STREET, ALONG ALEXANDRA STREET	INTO THE TAXI RANK AND
	SETTING DOWN	AND PICKING UP PASSENGERS:		
	STREET INTO 2.NARROWTEX	INTO LOSKOP ROAD. FO BROOMCLIFFE ROAD. FO BANK ROAD.	T INTO ALEXANDRA	

		transport Department: Transport Province of KwaZulu-Natal	GAZETTE LGKZNG35-2023-NOV REGION: ALL
12.16	FROM APPROVE SCHOOL, INTO HELLET ROAD, F	P29, NTABAMHLOPHE ROAD, OFFLOADING OI	IHLUNGWINI SCHOOL, A 1416, LOADING AND OFFLOADING INTO EMTSHEZI HIGH NLY PASS SHAYAMOYA, NEWLANDS, LOCKSLOY, WEMBEZI INTO A MARTIN ROAD, IN LEFT INTO ALEXANDRA STREET INTO THE TAXI RANK, OFFLOADING AND LOADING
	ALTERNATIVE FROM P29 INTO AND RETURN.	HARRY MILLER ROAD, SUBWAY ROAD, ALBEI	RT STREET ALONG ALEXANDRA STREET, INTO THE TAXI RANK, OFFLOADING, LOADING
12.17	2202EN2202EN0	0050210 - SOBABILI TO ESCOURT	
	EMTSHEZI HIGH	SCHOOL, SHAYAMOYA, NEWLANDS, LOCHSL	D1241, LEFT INTO P29 NTABAMHLOPHE ROAD LOADING AND OFFLOADING. PASS OY, WEMBEZI INTO MARTIN ROAD, HELLET ALEXANDRA STREET INTO THE TAXI RANK AND RETURN ALONG THE FORWARD ROUTE
	ALTRERANTIVE	ROUTE	
	FROM P29 INTO RETURN.	HARRY MILLER ROAD, SUBWAY ROAD, ALBE	RT STREET, PHILLIP STREET ALONG ALEXANDRA STREET INTO THE TAXI RANK AND
	SETTING DOWN	AND PICKING UP PASSENGERS:	
	STREET INTO 1 2.NARROWTEX	NTO LOSKOP ROAD. O BROOMCLIFFE ROAD. O BANK ROAD.	ALEXANDRA
12.18	FROM APPROVE WAY. UP TO WE		TURN LEFT INTO P29 NTABAMHLOPHE ROAD LOADING AND OFFLOADING ALONG THE ROAD, HELLET ROAD, RICHMOND ROAD, CONNOR STREET ,TURN INTO ALEXANDRA D ROUTE IN REVERSE.
12.19	FROM APPROVE STREET, LEFT II ROAD, PROCEE REVERSE ROUT ALTERNATIVE B FROM KHWEZI U STRAIGHT TILL	NTO ALBERT STREET DROP/PICK ALONG LEF D STRAIGHT THEN RIGHT UNNAMED ROAD TO ES TO ESTCOURT TAXI RANK. ACKWARD ROUTE: UNNMAED ROADS WITH PASSENGERS INTO L	RS TURN RIGHT INTO ALEXANDRA STREET CROSSING ROBOTS TURN RIGHT PATERSON I LORNE STREET CROSSING THE BRIDGE DROP/PICK PROCEED, TURN LEFT KEMPS O KHWEZI DROPPING OFF PASSENGERS AND PICKING UP PASSENGERS ALONG ROAD IN EFT KEMPS ROAD, TURN RIGHT R103 CROSSING THE BRIDGE BECOMES LORNE STREET IT PHILIP STREET THEN RIGHT INTO APPROVED TAXI RANK IN ESTCOURT

	T T	Cransport Department: Transport Province of KwaZulu-Natal		GAZETTE LGKZNG35-2023-NOV REGION: ALL
1)	Application Number	er: APP0166329	2)	Gazette Number: LGKZNG35-2023-NOV
3)	Applicant: NA NDE ID NO. 4902120524 Association: ESTC		4)	Applicant Address: P O BOX 2141 ESTCOURT
5)	Existing Licence H ID NO. NOT APPLIC	Iolder: NOT APPLICABLE CABLE	6)	3310 Existing Licence Holder Address: NOT APPLICABLE
7)	Type of application	n: NEW OPERATING LICENCE	8)	Operating Licence Number: LKNKZN0119761
9)	Vehicle Type: MINI	BUS	10)	1 X 13 (SEATED) + 0 (STANDING)
11)	Region: UTHUKEL	A		
12.1	FROM APPROVED PROCEED ALONG I ROAD, RICHMOND FORWARD ROUTE ALTERNATIVE ROU	P29 OFFLOADING, PÅSS SHAYAMOYA, NEWLANDS, LOCK ROAD, CONNOR STREET, TURN LEFT TO ALEXANDRA ST IN REVERSE.	SLOY, V REET IN	DADING TOWARDS ESCOURT PASS UMTSHEZI HIGH SCHOOL, VEMBEZI TOWNSHIP ALONG P29 INTO MARTIN ROAD, HELLET ITO TAXI RANK OFFLOAD AND LOAD AND RETURN ALONG D ALONG ALEXANDRA STREET, INTO TAXI RANK.
12.2	1. PASSENGERS M. 2. ON THE INBOUNI JOHANNESBURG N. DESTINATION RAN 3. ON THE RETURN MUST BE SUPPLIED 5. WITHOUT HAVIN. (B) OF ACT 22 OF 2 BE SUPPLIED TO TI 6. AT RANKS, WHE THE RANK, EXCESS 7. RANK PERMITS C PARTICULAR MAJC 8. THE VEHICLE M. 9. THE ALLOCATIOI GOOD FAITH AND S DUE TO IT HAVING	D TRIP TO DURBAN, PIETERMARITZBURG, EMPANGENI, V IO PASSENGERS MAY BE PICKED UP ENROUTE FROM LE K. IT TRIP TO DUNDEE, NO PASSENGERS MAY BE SET DOWN ING ON PRIVATE PROPERTY IS NOT PERMITTED WITHOU D TO THE BOARD BEFORE UPLIFTING THE OPERATING LI G ENTERED INTO AN AGREEMENT WITH THE OTHER OPE 000, PICKING UP OR SETTING DOWN OF PASSENGERS O HE BOARD. THER ON-STREET OR OFF-STREET, ONLY THE TAXIS THA S VEHICLES MUST HOLD ELSEWHERE AT DESIGNATED H PR TETTERS OF AUTHORITY MUST BE PRODUCED WHEN 78 TOWNS AND CITIES AND IN PARTICULAR IN RESPECT JST BE COVERED BY MOTOR VEHICLE INSURANCE AS W N OF ANY ROUTE OR PORTION OF HE ROUTE IS SUBJEC SUCH ROUTE WILL BE INVALID SHOULD IT TRANSPIRE T	VEREEN AVING JT THE JT THE CENCE ERATOR N SUCH AT CAN I IOLDING I UPLIFT OF INTE ELL AS T TO TH IAT THE ORMATI	REACHING THE MAGISTERIAL DISTRICT OF ESCOURT. WRITTEN PERMISSION OF THE LANDLORD, A COPY OF WHICH IS ON A COMMON ROUTE, AS CONTEMPLATED BY SECTION 88 (2) I ROUTE IS NOT PERMITTED. A COPY OF SUCH AGREEMENT MUST BE ACCOMMODATED IN THE DEMARCATED AREA MAY OCCUPY ARREARS. ING, IN RESPECT OF ALL RANKS IN MUNICIPAL ARREARS, IN R:PROVINCIAL DESTINATIONS. PERSONAL LIABILITY INSURANCE. E CONDITION THAT HAS BEEN APPROVED AND ALLOCATED IN R: ROUTE OR PORTION THEREOF WILL, OR HAS CAUSED CONFLICT ON SUPPLIED TO THE BOARD, OR AS A RESULT OF AN ERROR. IN

		transport Department: Transport Province of KwaZulu-Natal		GAZETTE LGKZNG35-2023-NOV REGION: ALL
1)	Application Nur	nber: APP0165684	2)	Gazette Number: LGKZNG35-2023-NOV
3)	Applicant: SJ KI ID NO. 87110255 Association: NC	560081	4)	Applicant Address: P.O. BOX 3711 LADYSMITH 3370
5)	Existing Licence ID NO. NOT APP	e Holder: NOT APPLICABLE PLICABLE	6)	Existing Licence Holder Address: NOT APPLICABLE
7)	Type of applicat	ion: NEW OPERATING LICENCE	8)	Operating Licence Number: NOTAVAILABLE
9)	Vehicle Type: M	INIBUS	10)	1 X 15 (SEATED) + 0 (STANDING)
11)	Region: UTHUK	ELA		
12.1	HOUSE NO.47 D FROM HOME NC TRAIN BRIDGE (TO THE NJOKO UP THREE CHIL RIGHT BACK AM AT ACACIAVALL BULLAR ROAD / LEFT TO ANCHO DROP OF ONE (ON THE ACCACIAVILLE MAIN ROAD WHICH IS THE GR. HOUSE NEAR THE HALL AND PICK UP THREE CHILDR DREN THEN TURN LEFT GOING TO THE GUMEDE HOL D ENTER PROTEA ROAD TURN RIGHT TO WILLOW DF E PRIMARY SCHOOL THEN TURN RIGHT BACK TO PRI IT ALOE PARK PRIMARY SCHOOL AND DROP OFF THF	PROTEA ROAD AVEL ROAD I PI REN STILL ON TI JSE AND PICK I RIVE THEN TUR OTEA ROAD TH REE CHILDREN	TURN RIGHT TO MTHANDI AT THE BRIDGE BEFORE I REACH THE ICK UP FOUR CHILDREN AT THE DLAMINI HOUSE THEN PROCEED HE MAIN ROAD NEAR THE DIEP AT THE SITHOLE HOUSE AND PICK JP FOUR CHILDREN NEAR IMBALENHLE CRECHE THEN TURN IN LEFT TO FOXGLOVE AVENUE AND DROP OFF EIGHT CHILDREN IEN TURN LEFT TO CALANDULA ROAD THEN TURN RIGHT TO THEN TURN RIGHT GO BACK TO CALANDULA ROAD THEN TURN ILDREN THEN PROCEED TO MC VARMAN PRIMARY SCHOOL AND

	transport Department: Transport Province of KwaZulu-Natal		GAZETTE LGKZNG35-2023-NOV REGION: ALL
1)	Application Number: APP0165728	2)	Gazette Number: LGKZNG35-2023-NOV
3)	Applicant: PN KUNENE ID NO. 8404170802082 Association: NOT AVAILABLE	4)	Applicant Address: PO BOX 140 PAULPIETERSBURG 3180
5)	Existing Licence Holder: NOT APPLICABLE ID NO. NOT APPLICABLE	6)	Existing Licence Holder Address: NOT APPLICABLE
7)	Type of application: NEW OPERATING LICENCE	8)	Operating Licence Number: NOTAVAILABLE
9)	Vehicle Type: MINIBUS	10)	1 X 15 (SEATED) + 0 (STANDING)
11)	Region: UTHUKELA		
12.1	HOUSE PROCEED TO KHALISHWAYO HOUSE TO PICK UP 6 CHILDREN AT KUNENE HOUSE THEN GOING BACK TO P	RG PUBLIC PRIMARY SCHO JRN RIGHT TO P271 ROAD (3 CHILDREN PROCEED TO '271 I GO STRAIGHT AND TH GO STAIGHT THEN TURN L N WAIT THERE UNTIL THE S	GOING TO PADDAFONTEIN AREA TO PICK 5 CHILDREN KUNENE KWAVILAKAZI HOUSE TO PICK UP 1 CHILD CONTINUE TO PICK UP IEN AT THE T-JUNCTION TURN LEFT TO JOIN R33 AND FILL UP EFT TO PAULPIETERBURG PUBLIC PRIMARY SCHOOL DROP OFF SCHOOL IS OUT.

	transport Department: Transport Province of KwaZulu-Natal		GAZETTE LGKZNG35-2023-NOV REGION: ALL			
1)	Application Number: APP0166590	2)	Gazette Number: LGKZNG35-2023-NOV			
3)	Applicant: MJ MTHEMBU ID NO. 6612215295086 Association: SONKE LONG DISTANCE TAXI ASSOCIATION	4)	Applicant Address: NO 54 KEMP PLACE QUEENSBURG 4093			
5)	Existing Licence Holder: NOT APPLICABLE ID NO. NOT APPLICABLE	6)	Existing Licence Holder Address: NOT APPLICABLE			
7)	Type of application: NEW OPERATING LICENCE	8)	Operating Licence Number: NOTAVAILABLE			
9)	Vehicle Type: MINIBUS	10)	1 X 13 (SEATED) + 0 (STANDING)			
11)	Region: DURBAN CENTRAL					
12.1	21004R3202M910055768 - DURBAN TO STERKSPRUIT FROM LONG DISTANCE TAXI RANK (NATAL TECHNIKON CORNER SMI BECOMING N2 PROCEEDING WITH R61, TURN RIGHT AT MAGUSHENI, TAXI RANK AND RETURN USING THE SAME ROUTE.					
12.2	2206LS3202Y710055759 - DURBAN TO LIBODE FROM LONG DISTANCE TAXI RANK (NATAL TECHNICON CORNER SMIT BECOMES N2, PROCEEDING WITH R61 TO LIBODE. RETURN ROUTE S/					
12.3	2206LS32035310055761 - DURBAN TO TABANKULU.					
	FROM LONG DISTANCE TAXI RANK (NATAL TECHNIKON CORNER SMI BECOMING N2, PROCEEDING WITH R61, TURN RIGHT AT MAGUSHENI, ROUTE SAME AS FORWARD ROUTE.					
	RESTRICTIONS:ON FORWARD ROUTE NO PASSENGERS BE CONVEYE PASSING THE EASTERN CAPE BOARDER, BUT NO PICK UP OF PASSEN IN THE AREA (NLTTA SECTION 88)					
12.4	2206LS3203GK10055756 - DURBAN TO PORT ST. JOHNS. FORWARD DURBAN LONG DISTANCE TAXI RANK (NATAL TECKNIKON JOINING M4 WHICH BECOMES N2, THEN PROCEED WITH R61, TURN LE RANK. RETURN ROUTE SAME AS PER FORWARD ROUTE.					
12.5	2206LS3203IY10055754 - DURBAN TO LUSIKISIKI.					
	2206LS3203IY10055754 - DURBAN TO LUSIKISIKI. FROM LONG DISTANCE TAXI RANK (NATAL TECHNIKON CORNER SMITH STREET) IN THE CITY OF DURBAN (KZN) INTO MOORE ROAD JOINING M4, WHICH BECOMES N2, THEN PROCEED WITH R61 UP TO LUSIKISIKI TAXI RANK. RETURN SAME AS PER FORWARD ROUTE. RESTRICTIONS: NO PASSENGERS BE PICKED UP ALONG THE ROUTE ON FORWARD ROUTE. ON RETURN ROUTE NO PASSENGERS BE PICKED UP AFTER CROSSING THE BOARDER OF EASTERN CAPE, PASSENGERS MAY BE ONLY DROPPED OFF.					
12.6	2206LS3203JI10055758 - DURBAN TO FLAGSTAFF FROM LONG DISTANCE TAXI RANK (NATAL TECHNIKON CORNER SMIT BECOMING N2, PROCEEDING WITH R61, TURN LEFT AT MAGUSHENI U					
12.7	2206L3204141005766 - DURBAN TO QUEENSTOWN FROM LONG DISTANCE TAXI RANK (NATAL TECKNIKON, CORNER SMITH STREET), IN THE CITY OF DURBAN (KZN) INTO MOORE ROAD, JOINING M4, BECOMING N2, PROCEEDING WITH R61, TURN RIGHT AT MAGUSHENI, PASS MT. FRERE, UMTATA, PASS ENGCOBO UP TO QUEENSTOWN.RETURN ROUTESAME AS PER FORWARD ROUTE.					
12.8	2206LS3204KM10055764 - 6. DURBAN TO KING WILLIAMSTOWN.					
	FROM LONG DISTANCE TAXI RANK (NATAL TECHNIKON CORNER SMIT BECOMING N2, PROCEED WITH R61, TURN RIGHT AT MAGUSHENI, PA: ENTER KING WILLIAMS TOWN APPROVED TAXI RANK.					
	RETURN ROUTE SAME AS PER FORWARD ROUTE.					

	transport Department: Transport Province of KwaZulu-Natal		GAZETTE LGKZNG35-2023-NOV REGION: ALL			
1)	Application Number: APP0166595	2)	Gazette Number: LGKZNG35-2023-NOV			
3)	Applicant: SM NENE ID NO. 7705075583085 Association: SONKE LONG DISTANCE TAXI ASSOCIATION	4)	Applicant Address: 59 ST ANDREWS DURBAN 4001			
5)	Existing Licence Holder: NOT APPLICABLE ID NO. NOT APPLICABLE	6)	Existing Licence Holder Address: NOT APPLICABLE			
7)	Type of application: NEW OPERATING LICENCE	8)	Operating Licence Number: NOTAVAILABLE			
9)	Vehicle Type: MINIBUS	10)	1 X 15 (SEATED) + 0 (STANDING)			
11)	Region: DURBAN CENTRAL	,	· · · · · /			
12.1	21004R3020M910055768 - DURBAN TO STERKSPRUIT FROM LONG DISTANCE TAXI RANK (NATAL TECHNIKON CORNER SMITH STREET) IN THE CITY OF DURBAN (KZN), INTO MOORE ROAD, JOINING M4 BECOMING N2 PROCEEDING WITH R61, TURN RIGHT AT MAGUSHENI, PASS MT FRERE, UMTATA, PASS ENGCOBO, TURN RIGHT UP TO STERSPRUIT TAXI RANK AND RETURN USING THE SAME ROUTE.					
12.2	2206LS3202Y710055759 - DURBAN TO LIBODE FROM LONG DISTANCE TAXI RANK (NATAL TECHNICON CORNER SMITH STREET), IN THE CITY OF DURBAN (KZN), INTO MOORE ROAD, JOIN M4 WHICH BECOMES N2, PROCEEDING WITH R61 TO LIBODE. RETURN ROUTE SAME AS PER FORWARD ROUTE.					
12.3	2206LS32035310055761 - DURBAN TO TABANKULU.					
	FROM LONG DISTANCE TAXI RANK (NATAL TECHNIKON CORNER SMIT BECOMING N2, PROCEEDING WITH R61, TURN RIGHT AT MAGUSHENI, ROUTE SAME AS FORWARD ROUTE. RESTRICTIONS:ON FORWARD ROUTE NO PASSENGERS BE CONVEYE PASSING THE EASTERN CAPE BOARDER, BUT NO PICK UP OF PASSEN IN THE AREA (NLTTA SECTION 88)	PASS MT. ÀL	YLIFF, TURN LEFT AT PHÙTHI PROCEED TO TABANKULU. RETURN			
12.4	2206LS3203GK10055756 - DURBAN TO PORT ST. JOHNS. FORWARD DURBAN LONG DISTANCE TAXI RANK (NATAL TECKNIKON CORNER SMITH STREET) IN THE CITY OF DURBAN (KZN) INTO MOORE ROAD, JOINING M4 WHICH BECOMES N2, THEN PROCEED WITH R61, TURN LEFT AT MAGUSHENI, PASS FLAGSTAFF, LUSIKISIKI UP TO PORT ST. JOHNS TAXI RANK. RETURN ROUTE SAME AS PER FORWARD ROUTE.					
12.5	2206LS3203IY10055754 - DURBAN TO LUSIKISIKI.					
	2206LS3203IY1005574 - DURBAN TO LUSIKISIKI. FROM LONG DISTANCE TAXI RANK (NATAL TECHNIKON CORNER SMITH STREET) IN THE CITY OF DURBAN (KZN) INTO MOORE ROAD JOINING M4, WHICH BECOMES N2, THEN PROCEED WITH R61 UP TO LUSIKISIKI TAXI RANK. RETURN SAME AS PER FORWARD ROUTE. RESTRICTIONS: NO PASSENGERS BE PICKED UP ALONG THE ROUTE ON FORWARD ROUTE. ON RETURN ROUTE NO PASSENGERS BE PICKED UP AFTER CROSSING THE BOARDER OF EASTERN CAPE, PASSENGERS MAY BE ONLY DROPPED OFF.					
12.6	2206LS3203JI10055758 - DURBAN TO FLAGSTAFF FROM LONG DISTANCE TAXI RANK (NATAL TECHNIKON CORNER SMIT BECOMING N2, PROCEEDING WITH R61, TURN LEFT AT MAGUSHENI U	H STREET), I P TO FLAGSI	N THE CITY OF DURBAN (KZN), INTO MOORE ROAD, JOINING M4, AFF, AND RETURN USING THE SAME ROUTE			
12.7	2206LS32041410055766 - DURBAN TO QUEENSTOWN FROM LONG DISTANCE TAXI RANK (NATAL TECKNIKON, CORNER SMIT BECOMING N2, PROCEEDING WITH R61, TURN RIGHT AT MAGUSHENI, ROUTESAME AS PER FORWARD ROUTE.	TH STREET), PASS MT. FF	IN THE CITY OF DURBAN (KZN) INTO MOORE ROAD, JOINING M4, RERE, UMTATA, PASS ENGCOBO UP TO QUEENSTOWN.RETURN			
12.8	2206LS3204KM10055764 - 6. DURBAN TO KING WILLIAMSTOWN.					
	FROM LONG DISTANCE TAXI RANK (NATAL TECHNIKON CORNER SMIT BECOMING N2, PROCEED WITH R61, TURN RIGHT AT MAGUSHENI, PAS ENTER KING WILLIAMS TOWN APPROVED TAXI RANK.					
	RETURN ROUTE SAME AS PER FORWARD ROUTE.					

1		ansport		GAZETTE		
5		nsport		LGKZNG35-2023-NOV		
4		vince of KwaZulu-Natal		REGION: ALL		
1)	Application Number:	APP0166598	2)	Gazette Number: LGKZNG35-2023-NOV		
3)	Applicant: SM NENE ID NO. 770507558308	5	4)	Applicant Address:		
		LONG DISTANCE TAXI ASSOCIATION		59 ST ANDREWS DURBAN 4001		
5)	Existing Licence Hold ID NO. NOT APPLICA		6)	Existing Licence Holder Address: NOT APPLICABLE		
7)	Type of application: №	IEW OPERATING LICENCE	8)	Operating Licence Number: NOTAVAILABLE		
9)	Vehicle Type: MINIBU	S	10)	1 X 15 (SEATED) + 0 (STANDING)		
11)	Region: DURBAN CEI	NTRAL				
12.1	FROM LONG DISTANCE BECOMING N2 PROCE			N THE CITY OF DURBAN (KZN), INTO MOORE ROAD, JOINING M4 RE, UMTATA, PASS ENGCOBO, TURN RIGHT UP TO STERSPRUIT		
12.2	2206LS3202Y710055759 - DURBAN TO LIBODE FROM LONG DISTANCE TAXI RANK (NATAL TECHNICON CORNER SMITH STREET), IN THE CITY OF DURBAN (KZN), INTO MOORE ROAD, JOIN M4 WHICH BECOMES N2, PROCEEDING WITH R61 TO LIBODE. RETURN ROUTE SAME AS PER FORWARD ROUTE.					
12.3	2206LS3203531005576	1 - DURBAN TO TABANKULU.				
	FROM LONG DISTANCE TAXI RANK (NATAL TECHNIKON CORNER SMITH STREET), IN THE CITY OF DURBAN (KZN) INTO MOORE ROAD, JOINING M4, BECOMING N2, PROCEEDING WITH R61, TURN RIGHT AT MAGUSHENI, PASS MT. ALYLIFF, TURN LEFT AT PHUTHI PROCEED TO TABANKULU. RETURN ROUTE SAME AS FORWARD ROUTE. RESTRICTIONS:ON FORWARD ROUTE NO PASSENGERS BE CONVEYED ALONG THE ROUTE. RETURN ROUTE DROP OFF PASSENGERS AFTER PASSING THE EASTERN CAPE BOARDER, BUT NO PICK UP OF PASSENGERS UNLESS THERE IS AN AGREEMENT WITH THE ASSOCIATION OPERATING					
12.4	2206LS3203GK100S5756 - DURBAN TO PORT ST. JOHNS. FORWARD DURBAN LONG DISTANCE TAXI RANK (NATAL TECKNIKON CORNER SMITH STREET) IN THE CITY OF DURBAN (KZN) INTO MOORE ROAD, JOINING M4 WHICH BECOMES N2, THEN PROCEED WITH R61, TURN LEFT AT MAGUSHENI, PASS FLAGSTAFF, LUSIKISIKI UP TO PORT ST. JOHNS TAXI RANK. RETURN ROUTE SAME AS PER FORWARD ROUTE.					
12.5		- DURBAN TO LUSIKISIKI.				
	2206LS3203F10055794 - DURBAN TO LUSINISIN. FROM LONG DISTANCE TAXI RANK (NATAL TECHNIKON CORNER SMITH STREET) IN THE CITY OF DURBAN (KZN) INTO MOORE ROAD JOINING M4, WHICH BECOMES N2, THEN PROCEED WITH R61 UP TO LUSIKISIKI TAXI RANK. RETURN SAME AS PER FORWARD ROUTE. RESTRICTIONS: NO PASSENGERS BE PICKED UP ALONG THE ROUTE ON FORWARD ROUTE. ON RETURN ROUTE NO PASSENGERS BE PICKED UP AFTER CROSSING THE BOARDER OF EASTERN CAPE, PASSENGERS MAY BE ONLY DROPPED OFF.					
12.6	FROM LONG DISTANC	- DURBAN TO FLAGSTAFF E TAXI RANK (NATAL TECHNIKON CORNER SMITH S EDING WITH R61, TURN LEFT AT MAGUSHENI UP T		N THE CITY OF DURBAN (KZN), INTO MOORE ROAD, JOINING M4, AFF, AND RETURN USING THE SAME ROUTE		
12.7	FROM LONG DISTANC	EDING WITH R61, TURN RIGHT AT MAGUSHENI, PA	STREET), I SS MT. FR	N THE CITY OF DURBAN (KZN) INTO MOORE ROAD, JOINING M4, ERE, UMTATA, PASS ENGCOBO UP TO QUEENSTOWN.RETURN		
12.8	2206LS3204KM1005576	4 - 6. DURBAN TO KING WILLIAMSTOWN.				
	BECOMING N2, PROCE			I THE CITY OF DURBAN (KZN) INTO MOORE ROAD, JOINING M4, . UMTATA, BUTTERWORTH, KEI RIVER, TURN RIGHT PASS KOMGA,		
	RETURN ROUTE SAME AS PER FORWA	RD ROUTE.				

	I TANK	transport Department: Transport Province of KwaZulu-Natal		GAZETTE LGKZNG35-2023-NOV REGION: ALL	
1)	Application Numb	er: APP0166509	2)	Gazette Number: LGKZNG35-2023-NOV	
3)	Applicant: S DLAM ID NO. 530722556 Association: SON		4)	Applicant Address: 250 AVOCA HILLS DRIVE DURBAN 4000	
5)	Existing Licence I ID NO. NOT APPL	Holder: NOT APPLICABLE CABLE	6)	Existing Licence Holder Address: NOT APPLICABLE	
7)	Type of applicatio	n: NEW OPERATING LICENCE	8)	Operating Licence Number: NOTAVAILABLE	
9)	Vehicle Type: MIN	IBUS	10)	1 X 15 (SEATED) + 0 (STANDING)	
11)	Region: DURBAN	CENTRAL			
12.1	21004R3202M910055768 - DURBAN TO STERKSPRUIT FROM LONG DISTANCE TAXI RANK (NATAL TECHNIKON CORNER SMITH STREET) IN THE CITY OF DURBAN (KZN), INTO MOORE ROAD, JOINING M4 BECOMING N2 PROCEEDING WITH R61, TURN RIGHT AT MAGUSHENI, PASS MT FRERE, UMTATA, PASS ENGCOBO, TURN RIGHT UP TO STERSPRUIT TAXI RANK AND RETURN USING THE SAME ROUTE.				
12.2	2206LS3202Y710055759 - DURBAN TO LIBODE FROM LONG DISTANCE TAXI RANK (NATAL TECHNICON CORNER SMITH STREET), IN THE CITY OF DURBAN (KZN), INTO MOORE ROAD, JOIN M4 WHICH BECOMES N2, PROCEEDING WITH R61 TO LIBODE. RETURN ROUTE SAME AS PER FORWARD ROUTE.				
12.3	2206LS3203531005	5761 - DURBAN TO TABANKULU.			
	BECOMING N2, PF			IN THE CITY OF DURBAN (KZN) INTO MOORE ROAD, JOINING M4, YLIFF, TURN LEFT AT PHUTHI PROCEED TO TABANKULU. RETURN	
		TERN CAPE BOARDER, BUT NO PICK UP OF PASSENGER		IE ROUTE. RETURN ROUTE DROP OFF PASSENGERS AFTER SS THERE IS AN AGREEMENT WITH THE ASSOCIATION OPERATING	
12.4	2206LS3203GN10055756 - DURBAN TO PORT ST. JOHNS. FORWARD DURBAN LONG DISTANCE TAXI RANK (NATAL TECKNIKON CORNER SMITH STREET) IN THE CITY OF DURBAN (KZN) INTO MOORE ROAD, JOINING M4 WHICH BECOMES N2, THEN PROCEED WITH R61, TURN LEFT AT MAGUSHENI, PASS FLAGSTAFF, LUSIKISIKI UP TO PORT ST. JOHNS TAXI RANK. RETURN ROUTE SAME AS PER FORWARD ROUTE.				
12.5					
	2206LS3203IY10055754 - DURBAN TO LUSIKISIKI. FROM LONG DISTANCE TAXI RANK (NATAL TECHNIKON CORNER SMITH STREET) IN THE CITY OF DURBAN (KZN) INTO MOORE ROAD JOINING M4, WHICH BECOMES N2, THEN PROCEED WITH R61 UP TO LUSIKISIKI TAXI RANK. RETURN SAME AS PER FORWARD ROUTE. RESTRICTIONS: NO PASSENGERS BE PICKED UP ALONG THE ROUTE ON FORWARD ROUTE. ON RETURN ROUTE NO PASSENGERS BE PICKED UP AFTER CROSSING THE BOARDER OF EASTERN CAPE, PASSENGERS MAY BE ONLY DROPPED OFF.				
12.6	FROM LONG DIST.	5758 - DURBAN TO FLAGSTAFF ANCE TAXI RANK (NATAL TECHNIKON CORNER SMITH ST OCEEDING WITH R61, TURN LEFT AT MAGUSHENI UP TC		N THE CITY OF DURBAN (KZN), INTO MOORE ROAD, JOINING M4, FAFF, AND RETURN USING THE SAME ROUTE	
12.7	2206L32041410057766 - DURBAN TO QUEENSTOWN FROM LONG DISTANCE TAXI RANK (NATAL TECKNIKON, CORNER SMITH STREET), IN THE CITY OF DURBAN (KZN) INTO MOORE ROAD, JOINING M4, BECOMING N2, PROCEEDING WITH R61, TURN RIGHT AT MAGUSHENI, PASS MT. FRERE, UMTATA, PASS ENGCOBO UP TO QUEENSTOWN.RETURN ROUTESAME AS PER FORWARD ROUTE.				
12.8	2206LS3204KM100	55764 - 6. DURBAN TO KING WILLIAMSTOWN.			
	BECOMING N2, PR ENTER KING WILL			N THE CITY OF DURBAN (KZN) INTO MOORE ROAD, JOINING M4, F. UMTATA, BUTTERWORTH, KEI RIVER, TURN RIGHT PASS KOMGA,	
	RETURN ROUTE SAME AS PER FOR	RWARD ROUTE.			

ð	transport		GAZETTE		
2	Transport		REGION: ALL		
	Province of KwaZulu-Natal		REGION: ALL		
1)	Application Number: APP0166513	2)	Gazette Number: LGKZNG35-2023-NOV		
3)	Applicant: MR DLAMINI ID NO. 7808055391089 Association: SONKE LONG DISTANCE TAXI ASSOCIATION	4)	Applicant Address: 6 ALMOND AVENUE CIRCLE GARDEN WYEBANK 3610		
5)	Existing Licence Holder: NOT APPLICABLE ID NO. NOT APPLICABLE	6)	Existing Licence Holder Address: NOT APPLICABLE		
7)	Type of application: NEW OPERATING LICENCE	8)	Operating Licence Number: NOTAVAILABLE		
9)	Vehicle Type: MINIBUS	10)	1 X 15 (SEATED) + 0 (STANDING)		
11)	Region: DURBAN CENTRAL				
12.1	21004R3202M910055768 - DURBAN TO STERKSPRUIT FROM LONG DISTANCE TAXI RANK (NATAL TECHNIKON CORNER SMITH STREET) IN THE CITY OF DURBAN (KZN), INTO MOORE ROAD, JOINING M4 BECOMING N2 PROCEEDING WITH R61, TURN RIGHT AT MAGUSHENI, PASS MT FRERE, UMTATA, PASS ENGCOBO, TURN RIGHT UP TO STERSPRUIT TAXI RANK AND RETURN USING THE SAME ROUTE.				
12.2	2206LS3202Y710055759 - DURBAN TO LIBODE FROM LONG DISTANCE TAXI RANK (NATAL TECHNICON CORNER SMITH STREET), IN THE CITY OF DURBAN (KZN), INTO MOORE ROAD, JOIN M4 WHICH BECOMES N2, PROCEEDING WITH R61 TO LIBODE. RETURN ROUTE SAME AS PER FORWARD ROUTE.				
12.3	2206LS32035310055761 - DURBAN TO TABANKULU. FROM LONG DISTANCE TAXI RANK (NATAL TECHNIKON CORNER SMITH STREET), IN THE CITY OF DURBAN (KZN) INTO MOORE ROAD, JOINING M4, BECOMING N2, PROCEEDING WITH R61, TURN RIGHT AT MAGUSHENI, PASS MT. ALYLIFF, TURN LEFT AT PHUTHI PROCEED TO TABANKULU. RETURN ROUTE SAME AS FORWARD ROUTE. RESTRICTIONS:ON FORWARD ROUTE NO PASSENGERS BE CONVEYED ALONG THE ROUTE. RETURN ROUTE DROP OFF PASSENGERS AFTER PASSING THE EASTERN CAPE BOARDER, BUT NO PICK UP OF PASSENGERS UNLESS THERE IS AN AGREEMENT WITH THE ASSOCIATION OPERATING IN THE AREA (INLTTA SECTION 88).				
12.4	2206LS3203GK10055756 - DURBAN TO PORT ST. JOHNS. FORWARD DURBAN LONG DISTANCE TAXI RANK (NATAL TECKNIKON CORNER SMITH STREET) IN THE CITY OF DURBAN (KZN) INTO MOORE ROAD, JOINING M4 WHICH BECOMES N2, THEN PROCEED WITH R61, TURN LEFT AT MAGUSHENI, PASS FLAGSTAFF, LUSIKISIKI UP TO PORT ST. JOHNS TAXI RANK. RETURN ROUTE SAME AS PER FORWARD ROUTE.				
12.5	RETURN ROUTE SAME AS PER FORWARD ROUTE. 2206LS3203IY10055754 - DURBAN TO LUSIKISIKI. FROM LONG DISTANCE TAXI RANK (NATAL TECHNIKON CORNER SMITH STREET) IN THE CITY OF DURBAN (KZN) INTO MOORE ROAD JOINING M4, WHICH BECOMES N2, THEN PROCEED WITH R61 UP TO LUSIKISIKI TAXI RANK. RETURN SAME AS PER FORWARD ROUTE. RESTRICTIONS: NO PASSENGERS BE PICKED UP ALONG THE ROUTE ON FORWARD ROUTE. ON RETURN ROUTE NO PASSENGERS BE PICKED UP AFTER CROSSING THE BOARDER OF EASTERN CAPE, PASSENGERS MAY BE ONLY DROPPED OFF.				
12.6	2206LS3203JI10055758 - DURBAN TO FLAGSTAFF FROM LONG DISTANCE TAXI RANK (NATAL TECHNIKON CORNER SM BECOMING N2, PROCEEDING WITH R61, TURN LEFT AT MAGUSHENI				
12.7	2206LS32041410055766 - DURBAN TO QUEENSTOWN FROM LONG DISTANCE TAXI RANK (NATAL TECKNIKON, CORNER SN BECOMING N2, PROCEEDING WITH R61, TURN RIGHT AT MAGUSHEN ROUTESAME AS PER FORWARD ROUTE.	MITH STREET), I NI, PASS MT. FR	N THE CITY OF DURBAN (KZN) INTO MOORE ROAD, JOINING M4. ERE, UMTATA, PASS ENGCOBO UP TO QUEENSTOWN.RETURN		
12.8	ROUTESAME AS PER FORWARD ROUTE. 2206LS3204KM10055764 - 6. DURBAN TO KING WILLIAMSTOWN. FROM LONG DISTANCE TAXI RANK (NATAL TECHNIKON CORNER SMITH STREET) IN THE CITY OF DURBAN (KZN) INTO MOORE ROAD, JOINING M4, BECOMING N2, PROCEED WITH R61, TURN RIGHT AT MAGUSHENI, PASS MT AYLIFF. UMTATA, BUTTERWORTH, KEI RIVER, TURN RIGHT PASS KOMGA, ENTER KING WILLIAMS TOWN APPROVED TAXI RANK. RETURN ROUTE SAME AS PER FORWARD ROUTE.				

Z		Cransport Department: Transport Province of KwaZulu-Natal		GAZETTE LGKZNG35-2023-NOV REGION: ALL			
)	Application Numb		2)	Gazette Number: LGKZNG35-2023-NOV			
)	Applicant: MG MV ID NO. 5712245855	ELASE	2) 4)	Applicant Address: 32 BERK SHIRE DRIVE NEW GERMANY DURBAN 3610			
)	Existing Licence H ID NO. NOT APPLI	loider: NOT APPLICABLE CABLE	6)	Existing Licence Holder Address: NOT APPLICABLE			
)		n: NEW OPERATING LICENCE	8)	Operating Licence Number: LGKZN1303000408			
)	Vehicle Type: MIN Region: DURBAN		10)	1 X 9-16 (SEATED) + 0 (STANDING)			
1) 2.1		7454 - CHESTERVILLE TO DURBAN					
2.2	ROPAD, TURN RIG INTO N3 TURN LEF SRVICE ROAD BEH WARWICK AVENUE OFF-RAMP, TURN I ROAD, INTOMAHLA	HT INTO WIGGINS ROAD, LEFT INTO BELLA T INTO BEREA ROAD NORTH, PROCEED T IND ENGLISH MARKET) INTO TOMATO HAI E, TURN LEFT INTO CANONGATE ROAD, PR LEFT INTO BRICKFIELD, TURN RIGHT INTO	AIR ROAD, INTO JAN SM O OLD DUTCH ROAD, II LL TAXI RANK AND RET ROCEED THE WESTERM JAN SMUTS HIGHWAY	ALONG MAHLATHI ROAD INTO NETLLETON ROAD, INTO WIGGIN MUTS HIGHWAY, TURN LEFT INTO BRICKFIELD ROAD, TURN LEF NTO ALICE STREET (RIGHT INTO MARKET ROAD OR RIGHT INTO "URN AS FOLLOWS: FROM TOMATO HALL TAXI RANK INTO N FREEWAY (N3), WESTBOUND, TURN LEFT INTO BRICKFIELD R , TURN LEFT INTO BELLAIR ROAD, TURN RIGHT INTO WIGGINS TOWNSHIP AND TO CHESERVILLE EXTENSION 3 TAXI RANK.			
		LLE TOWNSHIP, CHESTERVILLE EXTENSIO	ON 1&2 TO DURBAN (TC	DMATOHALL TAXI RANK).			
	INWARD ROUTE: FROM CHESTERVILLE, CHESTERVILLE EXTENSION 2, TURN INTO INGWENYA ROAD, INTO DENIS SHEPSTONE ROAD, INTO CHESTERVILLE EXTENSION 1, RETURN ALONG DENI SHEPTONE ROAD, TURN RIGHT INTO BOOTH ROAD, LEFT TO BELLAIR ROAD RIGHT INTO UMBILO RIGHT INTO FRANCOIS ROAD, TURN LEFT INTO UMBILO ROAD, TURN RIGHT INTO BEREA ROAD (LEFT INTO WARWICK AVENUE, RIGHT INTO ALICE STREET, RIGHT INTO SOLDIERS' WAY, RIGHT INTO PINE STREET) ORI, LEFT INTO WEST STREET, TURN LEFT INTO ALICE STREET, TURN LEFT INTO PINE STREET) TURN RIGHT INTO RUSSELL STREET, TURN LEFT INTO LEOPOLD STREET, LEFT INTO MARKET ROAD RIGHT INTO SERVICE ROAD BEHIND THE ENGLISH MARKET, TO TOMATO HALL TAXI RANK AND RETURN AS FOLLOWS.						
	RETURN.	RETURN.					
	FRANCOIS ROAD, I RETURN ALONG D	LEFT INTO BELLAIR ROAD RIGHT INTO BO	OTH ROAD, TURN LEFT	EET, TURN RIGHT INTO SYDNEY ROAD, TURN RIGHT INTO FINTO DENIS SHEPSTONE INTO CHESTERVILLE EXTENSION AN O A ROAD LEADING TO CHESTERVILLE EXTENSION 2 AND			
		RS TO BE PICKED ALONG WEST STREET.					
2.3	INWARD JOURNEY			E LEFT INTO CANONGATE ROAD INTO THE WESTERN FREEWAY			
	(N3), LEFT INTO AN OFF-RAMP INTO SPINE ROAD RIGHT INTO SPINE ROAD EXTENSION LEADING TO THE WESTVILLE PRISON TAXI RANK. RETURN.						
	FROM WESTVILLE	FROM WESTVILLE PRISON INTO SPINE ROAD LEFT INTO ON RAMP INTO THE WESTERN FREEWAY (N3)EASTBOUND, INTO OLD DUTCH ROAD, RIGHT INTO MARKET ROAD, RIGHT INTO SERVICE STATION ROAD BEHIND THE ENGLISH MARKET, RIGHT INTO AGAIN INTO SERVICE ROAD INTO UNIVERSITY AVENUE TAXI RANK.					
	THE DURBAN PAVI 2.1 THE ROUTE TO RECOMMENDAT 2.2 THAT NO PICKI CENTRE OR ON ASSOCIATION IS		0/11/2003 ARE AMENDE SHOPPING 'IME AS THE	TVILLE TAXI ASSOCIATION WHO ARE PERMITTED TO OPERATE ED AS FOLLOWS:			
	RANK. 3. THAT THIS DEC WHEN THE ETHE AS REGARDS TH	DCIATION UTILIZES THE UNIVERSITY AVEN ISION IS REVIEWABLE BY THE BOARD AT T EKWINI MUNICIPALITY HAS MADE RECOMN IE NUMBERS OF VEHICLES NEEDED TO SA JAND ON THE ROUTE.	THE STAGE MENDATIONS ARE				
2.4	21004R2206LS0004	7453 - CHESTERVILLE TO INKOSI ALBERT	LUTHULI HOSPITAL				
	3 B: FROM CHESTE	RVILLE EXTENSION 1, 2 & 3 TO INKOSI ALI	BERT LUTHULI(CATO M	MANOR) HOSPITAL.			
	SHEPSTONE ROAD	LLE EXTENSION 3 INTO CHESTERVILLE TO	URN ALONG DENNIS S	ERVILLE EXTENSION 2 INTO NGWENYA ROAD , INTO DENNIS HEPSTONE, TURN RIGHT INTO BOOTH ROAD, RIGHT INTO BELL			
		IN BELLAIR ROAD OPPOSITE INKOSI ALBE		Non Hoor Trae.			

		transport Department: Transport Province of KwaZulu-Natal	GAZETTE LGKZNG35-2023-NOV REGION: ALL
12.5	ROUTE 1B FROM CHERSTE ALONG DENNIS ROAD, TURN LE SOLDIER WAY, I RIGHT INTO RUS TOMATO HALL 1 FROM WARWICI FRANCOIS ROA	SHEPSTONE ROAD, TÜRN RIGHT INTO BOOTH ROA FT INTO UMBILO ROAD, TÜRN RIGHT INTO BEREA RIGHT INTO PINE STREET. OR (LEFT INTO WEST ST SSELL STREET, TÜRN LEFT INTO LEOPOLD, LEFT IN AXI AND RETURN. (AVENUE (TOMATO HALL TAXI RANK) TÜRN LEFT II D, LEFT INTO BELLAIR ROAD, RIGHT INTO BOOTH R D EDNNIS SHEPSTONE, INTO NGWENYA ROAD, TÜR	INTO DENIS SHEPSTONE ROAD, INTO CHESTERVILLE EXTENSION1, RETURN D, LEFT INTO BELLAIR ROAD RIGHT INTO UMBILO ROAD RIGHT INTO FRANCOIS OAD (LEFT INTO WARWICK AVENUE RIGHT INTO ALICE STREET, RIGHT INTO SEET, TURN LEFT INTO ALIWAL STREET, TURN LEFT INTO PINE STREET), TURN TO MARKET ROAD, RIGHT INTO SERVICE ROAD BEHIND THE ENGLISH MARKET TO NTO WEST STREET, TURN RIGHT INTO SYDNEY ROAD, TURN RIGHT INTO DAD, TURN LEFT INTO DENNIS SHEPSTONE, INTO CHESTERVILLE EXTENSION AND N LEFT INTO A ROAD LEADING TO CHESTERVILLE EXTENSION 2 AND PROCEED TO
12.6	2206KN2A6H1XC FROM CHESTEF INWARD JOURN FROM CHESTEF SHEPSTONE RC ROAD TAXI RAN RETURN JOURN FROM THE TAXI BOOTH ROAD, L	RVILLE EXTENSION 3 INTO CHESTERVILLE TOWNSH IAD, INTO CHESTERVILLE EXTENSION 1 RETURN AL K ON BELLAIR ROAD OPPOSITE INKOSI ALBERT LU IEY RANK ON BELLAIR ROAD OPPOSITE INKOSI ALBER EFT INTO DENNIS SHEPSTONE ROAD INTO CHESTE	ULI (CATO MANOR) HOSPITAL IP, INTO CHESTERVILLE EXTENSION 2 INTO NGWENYA ROAD, INTO DENNIS ONG DENNIS SHEPSTONE TURN RIGHT INTO BOOTH ROAD, RIGHT INTO BELLAIR

plicant: FS M NO. 5107145. sociation: SC isting Licenc NO. NOT APF pe of applica hicle Type: M gion: DURBA 1004R3202M91 ROM LONG DI	218085 DNKE LONG DISTANCE TAXI ASSOCIATION e Holder: NOT APPLICABLE PLICABLE tion: NEW OPERATING LICENCE IIINIBUS IN CENTRAL 0055768 - DURBAN TO STERKSPRUIT STANCE TAXI RANK (NATAL TECHNIKON CORNER SMI PROCEEDING WITH R61, TURN RIGHT AT MAGUSHENI,		Gazette Number: LGKZNG35-2023-NOV Applicant Address: J 347 UMLAZI T/SHIP P O UMLAZI 4066 Existing Licence Holder Address: NOT APPLICABLE Operating Licence Number: NOTAVAILABLE 1 X 15 (SEATED) + 0 (STANDING)				
plicant: FS M NO. 5107145. sociation: SC isting Licenc NO. NOT APF pe of applica hicle Type: M gion: DURBA 1004R3202M91 ROM LONG DI	INGUNI 218085 DNKE LONG DISTANCE TAXI ASSOCIATION e Holder: NOT APPLICABLE PLICABLE tion: NEW OPERATING LICENCE IINIBUS IN CENTRAL 0055768 - DURBAN TO STERKSPRUIT STANCE TAXI RANK (NATAL TECHNIKON CORNER SMI PROCEEDING WITH R61, TURN RIGHT AT MAGUSHENI,	4) 6) 8) 10)	Applicant Address: J 347 UMLAZI T/SHIP P O UMLAZI 4066 Existing Licence Holder Address: NOT APPLICABLE Operating Licence Number: NOTAVAILABLE				
NO. NOT APP oe of applica hicle Type: M gion: DURBA 1004R3202M91 ROM LONG DI	PLICABLE tion: NEW OPERATING LICENCE IINIBUS IN CENTRAL 0055768 - DURBAN TO STERKSPRUIT STANCE TAXI RANK (NATAL TECHNIKON CORNER SMI PROCEEDING WITH R61, TURN RIGHT AT MAGUSHENI,	8) 10) ITH STREET) II	NOT APPLICABLE Operating Licence Number: NOTAVAILABLE				
hicle Type: M gion: DURBA 1004R3202M91 ROM LONG DI	IINIBUS IN CENTRAL 0055768 - DURBAN TO STERKSPRUIT STANCE TAXI RANK (NATAL TECHNIKON CORNER SMI PROCEEDING WITH R61, TURN RIGHT AT MAGUSHENI,	10)					
gion: DURBA	N CENTRAL 0055768 - DURBAN TO STERKSPRUIT STANCE TAXI RANK (NATAL TECHNIKON CORNER SMI PROCEEDING WITH R61, TURN RIGHT AT MAGUSHENI,	ITH STREET) I	1 X 15 (SEATED) + 0 (STANDING)				
- 1004R3202M91 ROM LONG DI	0055768 - DURBAN TO STERKSPRUIT STANCE TAXI RANK (NATAL TECHNIKON CORNER SMI) PROCEEDING WITH R61, TURN RIGHT AT MAGUSHENI,						
ROM LONG DI	STANCE TAXI RANK (NATAL TECHNIKON CORNER SMI PROCEEDING WITH R61, TURN RIGHT AT MAGUSHENI,						
		, PASS MT FRE	21004R3202M910055768 - DURBAN TO STERKSPRUIT FROM LONG DISTANCE TAXI RANK (NATAL TECHNIKON CORNER SMITH STREET) IN THE CITY OF DURBAN (KZN), INTO MOORE ROAD, JOINING M4 BECOMING N2 PROCEEDING WITH R61, TURN RIGHT AT MAGUSHENI, PASS MT FRERE, UMTATA, PASS ENGCOBO, TURN RIGHT UP TO STERSPRUIT TAXI RANK AND RETURN USING THE SAME ROUTE.				
2206LS3202Y710055759 - DURBAN TO LIBODE FROM LONG DISTANCE TAXI RANK (NATAL TECHNICON CORNER SMITH STREET), IN THE CITY OF DURBAN (KZN), INTO MOORE ROAD, JOIN M4 WHICH BECOMES N2, PROCEEDING WITH R61 TO LIBODE. RETURN ROUTE SAME AS PER FORWARD ROUTE.							
2206LS32035310055761 - DURBAN TO TABANKULU.							
FROM LONG DISTANCE TAXI RANK (NATAL TECHNIKON CORNER SMITH STREET), IN THE CITY OF DURBAN (KZN) INTO MOORE ROAD, JOINING M4, BECOMING N2, PROCEEDING WITH R61, TURN RIGHT AT MAGUSHENI, PASS MT. ALYLIFF, TURN LEFT AT PHUTHI PROCEED TO TABANKULU. RETURN ROUTE SAME AS FORWARD ROUTE. RESTRICTIONS:ON FORWARD ROUTE NO PASSENGERS BE CONVEYED ALONG THE ROUTE. RETURN ROUTE DROP OFF PASSENGERS AFTER PASSING THE EASTERN CAPE BOARDER, BUT NO PICK UP OF PASSENGERS UNLESS THERE IS AN AGREEMENT WITH THE ASSOCIATION OPERATING							
IN THE AREA (NLTTA SECTION 88) 2206L53203GK10055756 - DURBAN TO PORT ST. JOHNS. FORWARD DURBAN LONG DISTANCE TAXI RANK (NATAL TECKNIKON CORNER SMITH STREET) IN THE CITY OF DURBAN (KZN) INTO MOORE ROAD, JOINING M4 WHICH BECOMES N2, THEN PROCEED WITH R61, TURN LEFT AT MAGUSHENI, PASS FLAGSTAFF, LUSIKISIKI UP TO PORT ST. JOHNS TAXI RANK. DET UPN POLITE SAME AS DEP FORWARD POLITE							
RETURN ROUTE SAME AS PER FORWARD ROUTE. 2206LS3203IY10055754 - DURBAN TO LUSIKISIKI. FROM LONG DISTANCE TAXI RANK (NATAL TECHNIKON CORNER SMITH STREET) IN THE CITY OF DURBAN (KZN) INTO MOORE ROAD JOINING M4, WHICH BECOMES N2, THEN PROCEED WITH R61 UP TO LUSIKISIKI TAXI RANK. RETURN SAME AS PER FORWARD ROUTE. RESTRICTIONS: NO PASSENGERS BE PICKED UP ALONG THE ROUTE ON FORWARD ROUTE. ON RETURN ROUTE NO PASSENGERS BE PICKED UP AFTER CROSSING THE BOARDER OF EASTERN CAPE, PASSENGERS MAY BE ONLY DROPPED OFF.							
OFF. 2206LS3203JI10055758 - DURBAN TO FLAGSTAFF FROM LONG DISTANCE TAXI RANK (NATAL TECHNIKON CORNER SMITH STREET), IN THE CITY OF DURBAN (KZN), INTO MOORE ROAD, JOINING M4, BECOMING N2, PROCEEDING WITH R61, TURN LEFT AT MAGUSHENI UP TO FLAGSTAFF, AND RETURN USING THE SAME ROUTE							
ROM LONG DI	PROCEEDING WITH R61, TURN RIGHT AT MAGUSHENI,	ITH STREET), I I, PASS MT. FR	N THE CITY OF DURBAN (KZN) INTO MOORE ROAD, JOINING M4, IERE, UMTATA, PASS ENGCOBO UP TO QUEENSTOWN.RETURN				
ROM LONG DIS ECOMING N2, 206LS32041410 ROM LONG DIS ECOMING N2,							
R E	COMING N2, I	COMING N2, PROCEEDING WITH R61, TURN RIGHT AT MAGUSHEN DUTESAME AS PER FORWARD ROUTE. 06LS3204KM10055764 - 6. DURBAN TO KING WILLIAMSTOWN. COM LONG DISTANCE TAXI RANK (NATAL TECHNIKON CORNER SMI COMING N2, PROCEED WITH R61, TURN RIGHT AT MAGUSHENI, P	COMING N2, PROCEEDING WITH R61, TURN RIGHT AT MAGUSHENI, PASS MT. FF DUTESAME AS PER FORWARD ROUTE.				

	transport Department: Transport Province of KwaZulu-Natal		GAZETTE LGKZNG35-2023-NOV REGION: ALL			
1)	Application Number: APP0166536	2)	Gazette Number: LGKZNG35-2023-NOV			
3)	Applicant: FS MNGUNI ID NO. 5107145218085 Association: SONKE LONG DISTANCE TAXI ASSOCIATION	4)	Applicant Address: J 347 UMLAZI T/SHIP P O UMLAZI 4066			
5)	Existing Licence Holder: NOT APPLICABLE ID NO. NOT APPLICABLE	6)	Existing Licence Holder Address: NOT APPLICABLE			
7)	Type of application: NEW OPERATING LICENCE	8)	Operating Licence Number: NOTAVAILABLE			
9)	Vehicle Type: MINIBUS	10)	1 X 15 (SEATED) + 0 (STANDING)			
11)	Region: DURBAN CENTRAL					
12.1	21004R3202M910055768 - DURBAN TO STERKSPRUIT FROM LONG DISTANCE TAXI RANK (NATAL TECHNIKON CORNER SMI BECOMING N2 PROCEEDING WITH R61, TURN RIGHT AT MAGUSHENI, TAXI RANK AND RETURN USING THE SAME ROUTE.					
12.2	2206LS3202Y710055759 - DURBAN TO LIBODE FROM LONG DISTANCE TAXI RANK (NATAL TECHNICON CORNER SMITH STREET), IN THE CITY OF DURBAN (KZN), INTO MOORE ROAD, JOIN M4 WHICH BECOMES N2, PROCEEDING WITH R61 TO LIBODE. RETURN ROUTE SAME AS PER FORWARD ROUTE.					
12.3	2206LS32035310055761 - DURBAN TO TABANKULU.					
	FROM LONG DISTANCE TAXI RANK (NATAL TECHNIKON CORNER SMI BECOMING N2, PROCEEDING WITH R61, TURN RIGHT AT MAGUSHENI, ROUTE SAME AS FORWARD ROUTE.					
	RESTRICTIONS:ON FORWARD ROUTE NO PASSENGERS BE CONVEYI PASSING THE EASTERN CAPE BOARDER, BUT NO PICK UP OF PASSEI IN THE AREA (NLTTA SECTION 88)					
12.4	2206LS3203GK10055756 - DURBAN TO PORT ST. JOHNS. FORWARD DURBAN LONG DISTANCE TAXI RANK (NATAL TECKNIKON JOINING M4 WHICH BECOMES N2, THEN PROCEED WITH R61, TURN LI RANK. RETURN ROUTE SAME AS PER FORWARD ROUTE.					
12.5						
	2206LS3203IY10055754 - DURBAN TO LUSIKISIKI. FROM LONG DISTANCE TAXI RANK (NATAL TECHNIKON CORNER SMITH STREET) IN THE CITY OF DURBAN (KZN) INTO MOORE ROAD JOINING M4, WHICH BECOMES N2, THEN PROCEED WITH R61 UP TO LUSIKISIKI TAXI RANK. RETURN SAME AS PER FORWARD ROUTE. RESTRICTIONS: NO PASSENGERS BE PICKED UP ALONG THE ROUTE ON FORWARD ROUTE. ON RETURN ROUTE NO PASSENGERS BE PICKED UP AFTER CROSSING THE BOARDER OF EASTERN CAPE, PASSENGERS MAY BE ONLY DROPPED OFF.					
12.6	2206LS3203,JI10055758 - DURBAN TO FLAGSTAFF FROM LONG DISTANCE TAXI RANK (NATAL TECHNIKON CORNER SMIT BECOMING N2, PROCEEDING WITH R61, TURN LEFT AT MAGUSHENI L					
12.7	2206L3204141005766 - DURBAN TO QUEENSTOWN FROM LONG DISTANCE TAXI RANK (NATAL TECKNIKON, CORNER SMITH STREET), IN THE CITY OF DURBAN (KZN) INTO MOORE ROAD, JOINING M4, BECOMING N2, PROCEEDING WITH R61, TURN RIGHT AT MAGUSHENI, PASS MT. FRERE, UMTATA, PASS ENGCOBO UP TO QUEENSTOWN.RETURN ROUTESAME AS PER FORWARD ROUTE.					
12.8	2206LS3204KM10055764 - 6. DURBAN TO KING WILLIAMSTOWN.					
	FROM LONG DISTANCE TAXI RANK (NATAL TECHNIKON CORNER SMIT BECOMING N2, PROCEED WITH R61, TURN RIGHT AT MAGUSHENI, PA ENTER KING WILLIAMS TOWN APPROVED TAXI RANK.					
	RETURN ROUTE SAME AS PER FORWARD ROUTE.					

		transport Department:		GAZETTE LGKZNG35-2023-NOV		
4		Transport Province of KwaZulu-Natal		REGION: ALL		
1)	Application Nur	nber: APP0166539	2)	Gazette Number: LGKZNG35-2023-NOV		
3)	Applicant: SN N ID NO. 6803215 Association: SC		4)	Applicant Address: D2015 SANGWANA ROAD KWAMAMSHU 4360		
5)	Existing Licenc ID NO. NOT APP	e Holder: NOT APPLICABLE PLICABLE	6)	Existing Licence Holder Address: NOT APPLICABLE		
7)	Type of applica	tion: NEW OPERATING LICENCE	8)	Operating Licence Number: NOTAVAILABLE		
9)	Vehicle Type: N	IINIBUS	10)	1 X 14 (SEATED) + 0 (STANDING)		
11)	Region: DURBA	N CENTRAL				
12.1	FROM LONG DI BECOMING N2 F	0055768 - DURBAN TO STERKSPRUIT STANCE TAXI RANK (NATAL TECHNIKON CORNER SMIT PROCEEDING WITH R61, TURN RIGHT AT MAGUSHENI, RETURN USING THE SAME ROUTE.	TH STREET) I PASS MT FRE	N THE CITY OF DURBAN (KZN), INTO MOORE ROAD, JOINING M4 ERE, UMTATA, PASS ENGCOBO, TURN RIGHT UP TO STERSPRUIT		
12.2	2206LS3202Y710055759 - DURBAN TO LIBODE FROM LONG DISTANCE TAXI RANK (NATAL TECHNICON CORNER SMITH STREET), IN THE CITY OF DURBAN (KZN), INTO MOORE ROAD, JOIN M4 WHICH BECOMES N2, PROCEEDING WITH R61 TO LIBODE. RETURN ROUTE SAME AS PER FORWARD ROUTE.					
12.3						
	BECOMING N2,	STANCE TAXI RANK (NATAL TECHNIKON CORNER SMIT PROCEEDING WITH R61, TURN RIGHT AT MAGUSHENI, S FORWARD ROUTE.	TH STREET), PASS MT. AL	IN THE CITY OF DURBAN (KZN) INTO MOORE ROAD, JOINING M4, YLIFF, TURN LEFT AT PHUTHI PROCEED TO TABANKULU. RETURN		
	PASSING THE E			HE ROUTE. RETURN ROUTE DROP OFF PASSENGERS AFTER SS THERE IS AN AGREEMENT WITH THE ASSOCIATION OPERATING		
12.4	2206LS3203GK10055756 - DURBAN TO PORT ST. JOHNS. FORWARD DURBAN LONG DISTANCE TAXI RANK (NATAL TECKNIKON CORNER SMITH STREET) IN THE CITY OF DURBAN (KZN) INTO MOORE ROAD, JOINING M4 WHICH BECOMES N2, THEN PROCEED WITH R61, TURN LEFT AT MAGUSHENI, PASS FLAGSTAFF, LUSIKISIKI UP TO PORT ST. JOHNS TAXI RANK.					
12.5		E SAME AS PER FORWARD ROUTE. 1055754 - DURBAN TO LUSIKISIKI.				
12.5	FROM LONG DIS WHICH BECOM RESTRICTIONS	STANCE TAXI RANK (NATAL TECHNIKON CORNER SMIT ES N2, THEN PROCEED WITH R61 UP TO LUSIKISIKI TA) NO PASSENGERS BE PICKED UP ALONG THE ROUTE	KI RANK. RET	N THE CITY OF DURBAN (KZN) INTO MOORE ROAD JOINING M4, TURN SAME AS PER FORWARD ROUTE. RO ROUTE. IDER OF EASTERN CAPE, PASSENGERS MAY BE ONLY DROPPED		
12.6	FROM LONG DIS	055758 - DURBAN TO FLAGSTAFF STANCE TAXI RANK (NATAL TECHNIKON CORNER SMIT PROCEEDING WITH R61, TURN LEFT AT MAGUSHENI U		N THE CITY OF DURBAN (KZN), INTO MOORE ROAD, JOINING M4, IAFF, AND RETURN USING THE SAME ROUTE		
12.7	FROM LONG DIS BECOMING N2,	0055766 - DURBAN TO QUEENSTOWN STANCE TAXI RANK (NATAL TECKNIKON, CORNER SMIT PROCEEDING WITH R61, TURN RIGHT AT MAGUSHENI, 8 PER FORWARD ROUTE.	TH STREET), I PASS MT. FF	IN THE CITY OF DURBAN (KZN) INTO MOORE ROAD, JOINING M4, RERE, UMTATA, PASS ENGCOBO UP TO QUEENSTOWN.RETURN		
12.8	2206LS3204KM1	0055764 - 6. DURBAN TO KING WILLIAMSTOWN.				
	BECOMING N2, ENTER KING WI	PROCEED WITH R61, TURN RIGHT AT MAGUSHENI, PAS LLIAMS TOWN APPROVED TAXI RANK.		N THE CITY OF DURBAN (KZN) INTO MOORE ROAD, JOINING M4, UMTATA, BUTTERWORTH, KEI RIVER, TURN RIGHT PASS KOMGA,		
	RETURN ROUTE SAME AS PER F	E ORWARD ROUTE.				

ð	transport		GAZETTE LGKZNG35-2023-NOV	
5	Transport Province of KwaZulu-Natal		REGION: ALL	
1)	Application Number: APP0166504	2)	Gazette Number: LGKZNG35-2023-NOV	
3)	Applicant: MZ MKHIZE ID NO. 6805145288086 Association: SONKE LONG DISTANCE TAXI ASSOCIATION	4)	Applicant Address: 32 UMNGENI CENTRE 273 UMOENI ROAD DURBAN 4001	
5)	Existing Licence Holder: NOT APPLICABLE ID NO. NOT APPLICABLE	6)	Existing Licence Holder Address: NOT APPLICABLE	
7)	Type of application: NEW OPERATING LICENCE	8)	Operating Licence Number: NOTAVAILABLE	
9)	Vehicle Type: MINIBUS	10)	1 X 15 (SEATED) + 0 (STANDING)	
11)	Region: DURBAN CENTRAL			
12.1	21004R3202M910055768 - DURBAN TO STERKSPRUIT FROM LONG DISTANCE TAXI RANK (NATAL TECHNIKON CORNER SMI BECOMING N2 PROCEEDING WITH R61, TURN RIGHT AT MAGUSHENI, TAXI RANK AND RETURN USING THE SAME ROUTE.	TH STREET) II PASS MT FRE	N THE CITY OF DURBAN (KZN), INTO MOORE ROAD, JOINING M4 RE, UMTATA, PASS ENGCOBO, TURN RIGHT UP TO STERSPRUIT	
12.2	2206LS3202Y710055759 - DURBAN TO LIBODE FROM LONG DISTANCE TAXI RANK (NATAL TECHNICON CORNER SMIT BECOMES N2, PROCEEDING WITH R61 TO LIBODE. RETURN ROUTE S/	TH STREET), II AME AS PER F	N THE CITY OF DURBAN (KZN), INTO MOORE ROAD, JOIN M4 WHICH FORWARD ROUTE.	
12.3	FROM LONG DISTANCE TAXI RANK (NATAL TECHNIKON CORNER SMI BECOMING N2, PROCEEDING WITH R61, TURN RIGHT AT MAGUSHENI, ROUTE SAME AS FORWARD ROUTE. RESTRICTIONS:ON FORWARD ROUTE NO PASSENGERS BE CONVEYI	RESTRICTIONS:ON FORWARD ROUTE NO PASSENGERS BE CONVEYED ALONG THE ROUTE. RETURN ROUTE DROP OFF PASSENGERS AFTER PASSING THE EASTERN CAPE BOARDER, BUT NO PICK UP OF PASSENGERS UNLESS THERE IS AN AGREEMENT WITH THE ASSOCIATION OPERATING		
12.4		2206LS3203GK10055756 - DURBAN TO PORT ST. JOHNS. FORWARD DURBAN LONG DISTANCE TAXI RANK (NATAL TECKNIKON CORNER SMITH STREET) IN THE CITY OF DURBAN (KZN) INTO MOORE ROAD, JOINING M4 WHICH BECOMES N2, THEN PROCEED WITH R61, TURN LEFT AT MAGUSHENI, PASS FLAGSTAFF, LUSIKISIKI UP TO PORT ST. JOHNS TAXI RANK.		
12.5	2206LS3203IY10055754 - DURBAN TO LUSIKISIKI. FROM LONG DISTANCE TAXI RANK (NATAL TECHNIKON CORNER SMITH STREET) IN THE CITY OF DURBAN (KZN) INTO MOORE ROAD JOINING M4, WHICH BECOMES N2, THEN PROCEED WITH R61 UP TO LUSIKISIKI TAXI RANK. RETURN SAME AS PER FORWARD ROUTE. RESTRICTIONS: NO PASSENGERS BE PICKED UP ALONG THE ROUTE ON FORWARD ROUTE. ON RETURN ROUTE NO PASSENGERS BE PICKED UP AFTER CROSSING THE BOARDER OF EASTERN CAPE, PASSENGERS MAY BE ONLY DROPPED OFF.			
12.6	2206LS3203,JI10055758 - DURBAN TO FLAGSTAFF FROM LONG DISTANCE TAXI RANK (NATAL TECHNIKON CORNER SMIT BECOMING N2, PROCEEDING WITH R61, TURN LEFT AT MAGUSHENI U			
12.7	2206LS32041410055766 - DURBAN TO QUEENSTOWN FROM LONG DISTANCE TAXI RANK (NATAL TECKNIKON, CORNER SMI BECOMING N2, PROCEEDING WITH R61, TURN RIGHT AT MAGUSHENI, ROUTESAME AS PER FORWARD ROUTE.	TH STREET), I , PASS MT. FR	N THE CITY OF DURBAN (KZN) INTO MOORE ROAD, JOINING M4, ERE, UMTATA, PASS ENGCOBO UP TO QUEENSTOWN.RETURN	
12.8	2206LS3204KM10055764 - 6. DURBAN TO KING WILLIAMSTOWN. FROM LONG DISTANCE TAXI RANK (NATAL TECHNIKON CORNER SMITH STREET) IN THE CITY OF DURBAN (KZN) INTO MOORE ROAD, JOINING M4, BECOMING N2, PROCEED WITH R61, TURN RIGHT AT MAGUSHENI, PASS MT AYLIFF. UMTATA, BUTTERWORTH, KEI RIVER, TURN RIGHT PASS KOMGA, ENTER KING WILLIAMS TOWN APPROVED TAXI RANK. RETURN ROUTE SAME AS PER FORWARD ROUTE.			

3		transport Department: Transport		GAZETTE LGKZNG35-2023-NOV	
4	ALCONOME SALES	Province of KwaZulu-Natal		REGION: ALL	
)	Application Nur	nber: APP0166369	2)	Gazette Number: LGKZNG35-2023-NOV	
)	Applicant: FH M ID NO. 41091602 Association: NT		4)	Applicant Address: 86 ARKWEST PLACE NEWLANDS WEST DURBAN 4037	
)	Existing Licence ID NO. NOT APP	e Holder: NOT APPLICABLE PLICABLE	6)	Existing Licence Holder Address: NOT APPLICABLE	
)	Vehicle Type: M		8) 10)	Operating Licence Number: LGKZN1403001956 1 X 9-16 (SEATED) + 0 (STANDING)	
1) 2.1	Region: GREAT				
2.2	FROM THE STAF 4 WITHIN NTUZU HIGHWAY RIGH DRIVE RIGHT IN ROAD AND PRO INTO THE M41 A	JMA TOWNSHÌP ALONG ITHENDELE DRIVE LÉ T INTO INTO M41 LEFT INTO UMHLANGA ROCI TO LIGHT HOUSE ROAD LEFT INTO AN ON RA	NEAR KWANOZAZA SHO FT INTO NTUZUMA ACO KS DRIVE INTO LIGHTH MP TO THE M4 RIGHT	DPPING CENTRE ALONG ANY OF THE INNER CIRCLE ROUTES 1 CESS ROAD INTO INDUSTRIAL PARK ROAD LEFT INTO PHOENIX OUSE ROAD LEFT INTO TANAGER WAY RIGHT INTO LAGOON INTO ARGYLE ROAD LEFT INTO UMGENI ROAD LEFT INTO UMGE TERNATIVE ROUTE ALONG THE M25 LEFT INTO THE N2 RIGHT	
2.2	FROM KWAMAS TO THE INNER (6.1.1 ALTERNAT FROM KWAMAS INGCEBO DRIVE TO THE INNER (HU MAIN TAXI RANK ON MALANDELA ROAD, I CIRCLE ROUTES WITHIN NTUZUMA AND TO TH IVE ROUTE HU MAIN TAXI RANK ON MALANDELA ROAD, I E, RIGHT INTO IBHUCU DRIVE, RIGHT INTO UM CIRCLE ROUTES WITHIN NTUZUMA TAKE-OUT	HE RANK ON ITHENDEL NTO BHEJANE ROAD, L IBHALANE, RIGHT INTO	EFT INTO NYALA ROAD, INTO ITHENDELE DRIVE AND PROCEED E DRIVE NEAR BHEKUZULU DRIVE. EFT INTO NYALA ROAD, INTO UNDIYAZANA GROVE, INTO I HOBHE AVENUE, LEFT INTO ITHENDELE DRIVE AND PROCEED YT ON ITHENDELE DRIVE NEAR BHEKUZULU DROVE.	
	FROM BESTER'S ROUTE(S) 1 TO 6.3. KWAMASHU FROM KWAMAS ROAD, RIGHT IN	4 ABOVE, AND TO THE END POINT ON ITHENE I CROSSROADS TO NTUZUMA HU CROSSROADS TAXI RANK, LEFT INTO MAI	DELE DRIVE AND BHEK LANDELA ROAD, LEFT I	NDELE DRIVE AND PROCEED TO ANY OF THE INNER CIRCLE UZULU DRIVE TAXI RANK. NTO KWAMASHU HIGHWAY (M25), LEFT INTO NTUZUMA ACCES E ROUTE(S) 1 TO 4 ABOVE, UNTIL THE END POINT ON ITHENDEL	
2.3	FROM ITHENDE RIGHT INTO KW RANK OR RIGHT	AMASHU HIGHWAY (M25) INTO NORTH COAS I INTO LEOPOLD STREET RIGHT INTO WARWI	T ROAD INTO UMGENI I ICK AVENUE INTO CEN	S ANY OF ROUTES (S) 1 TO 4 ABOVE INTO NTUZUMA ACESS RO/ ROAD (PROCEED TO SOLDIER'S WAY AND TO SOLDIER'S WAY T TENARY ROAD AND PROCEED TO CENTENARY ROAD TAXI RAN	
	ROUTES 1 TO 4		GHT INTO THE N2 LEFT	3 ANY OF THE INNER CIRCLE ROUTES WITHIN NTUZUMA AS PEF INTO INANDA ROAD (M21) INTO SEA COW LAKE ROAD RIGHT IN	
	UMGENI ROAD (M19) ALONG UMGENI ROAD AND PROCEED T	TO THE END POINTS AS		
	OLD DUTCH RO			THE N2 ALONG THE N2 LEFT INTO THE N3 ALONG THE N3 INTO ROAD TAXI RANK OR INTO ALICE STREET RIGHT INTO SOLDIER'	
	ROAD RIGHT IN INTO SOLDIER'S	TO BRICKHILL ROAD INTO POINT ROAD RIGH	T INTO BAY TERRACE F TO FIELD STREET AND	IORTH COAST ROAD INTO UMGENI ROAD LEFT INTO ARGYLE RIGHT INTO STANGER STREET LEFT INTO ORDNANCE ROAD LEI PROCEED TO SOLDIER'S WAY TAXI RANK OR INTO LEOPOLD D CENTENARY ROAD TAXI RANK.	
2.4		00049296 - NTUZUMA TO PINETOWN			
	WITHIN NTUZUN	A TOWNSHIP ALONG ITHENDELE DRIVE LEF	T INTO NTUZUMA ACCE OFF RAMP RIGHT INTO	ZENTRE ALONG ANY OF THE INNER CIRCLE ROUTES 1 TO 4 EDD ROAD RIGHT INTO KWAMASHU HIGHWAY (M25) TURN RIGHT UMGENI ROAD (M19) INTO ST JOHNS AVENUE RIGHT INTO OLD O THE END POINT ON HILL STREET.	
	FROM THE STARTING POINT ABOVE ALONG THE ROUTES INDICATED ABOVE RIGHT INTO THE N2 ALONG THE N2 INTO THE N3 INTO THE M13 RIGHT INTO OLD MAIN ROAD RIGHT INTO MOODIE STREET RIGHT INTO HILL STREET AND PROCEED TO THE END POINT ON HILL STREET. AND				
	VOLEK ROAD LE ESCOM ROAD R LEFT INTO MAL	EFT INTO SHEPSTONE ROAD LEFT INTO REGE RIGHT INTO OLD MAIN ROAD RIGHT INTO TRAI	ENT STREET RIGHT INT FFORD ROAD LEFT INT NTO ALEXANDER ROAL	INTO UMGENI ROAD (M19) ALONG THE M19 RIGHT INTO OTTO O CHELSEA AVENUE LEFT INTO CHELSEA AVENUE LEFT INTO O HILLCLIMB ROAD LEFT INTO KYALAMI ROAD INTO CIRCUIT RO D LEFT INTO OLD MAIN ROAD RIGHT INTO MOODIE STREET RIGH	
2.5	2206MY2206U20	0049297 - NTUZUMA TO VERULAM			
	WITHIN NTUZUN M25 LEFT INTO	A TOWNSHIP ALONG ITHENDELE DRIVE LEF	T INTO NTUZUMA ACCE	OPPING CENTRE ALONG ANY OF THE INNER CIRCLE ROUTES SS ROAD RIGHT INTO KWAMASHU HIGHWAY (M25) ALONG THE NTO WICK STREET LEFT INTO IRELAND STREET AND PROCEED	
	ALTERNATIVE R				



transport Department: Transport Province of KwaZulu-Natal GAZETTE

LGKZNG35-2023-NOV

REGION: ALL

12.6 21004R2206MY00049299 - DURBAN TO NTUZUMA

FROM SOLDIER'S WAY TAXI RANK RIGHT INTO FIELD STREET INTO ALBERT STREET INTO UMGENI ROAD INTO NORTH COAST ROAD INTO KWAMASHU HIGHWAY (M25) LEFT INTO NTUZUMA ACCESS ROAD ALONG NTUZUMA ACCESS ROAD RIGHT INTO ITHENDELE DRIVE AND PROCEED TO NTUZUMA ALONG ANY OF THE INNER CIRLE ROUTES WITHIN NTUZUMA.

FROM CENTENARY ROAD TAXI RANK RIGHT INTO MARKET ROAD LEFT INTO ALICE STREET LEFT INTO ALBERT STREET INTO UMGENI ROAD INTO NORTH COAST ROAD INTO KWAMASHU HIGHWAY (M25) AND PROCEED TO THE END POINT ALONG ROUTES IN 5.1 ABOVE.

FROM SOLDIER'S WAY TAXI RANK RIGHT INTO FIELD STREET LEFT INTO LEOPOLD STREET INTO CANONGATE ROAD OR FROM CENTENARY ROAD TAXI RANK RIGHT INTO MARKET ROAD RIGHT INTO LEOPOLD STREET INTO CANONGATE ROAD INTO THE WESTERN FREEWAY (N3) INTO THE N2 LEFT INTO KWAMASHU HIGHWAY (M25) AND PROCEED TO THE END POINT ALONG ROUTES IN 5.1 ABOVE.

		transport Department: Transport Province of KwaZulu-Natal		GAZETTE LGKZNG35-2023-NOV REGION: ALL
1)	Application Nun	nber: APP0166252	2)	Gazette Number: LGKZNG35-2023-NOV
3)	Applicant: SN N ID NO. 81052754 Association: IN/		4)	Applicant Address: 25 DUNBAR ROAD MAYVILLE DURBAN 4091
5)	Existing Licence ID NO. 91061055	e Holder: A HAFFEJEE 520080	6)	Existing Licence Holder Address: 8 120057 STREET INANDA CONGO 4310
7)	Type of applicat	ion: NORMAL TRANSFER	8)	Operating Licence Number: LGKZN1403002031
9)	Vehicle Type: M	INIBUS	10)	1 X 15 (SEATED) + 0 (STANDING)
11)	Region: GREAT	ER NORTH		
12.1		0054647 - EMTSHEBHENI TO KWA-MASHU CROSSROA BENI TAXI, RIGHT ALONG M25, RIGHT MALANDELA RC		CROSSROADS TAXI RANK.
12.2	FROM: EMTSHE	0054662 - EMTSHEBHENI TO KWA-MASHU MENS HOS BENI TAXI RANK TO KWAMASHU MENS HOSTEL RIGH HE END POINT AT THE INTERSECTION OF JABULA RO	T TO MALAND	ELA ROAD, LEFT INTO MUSA ROAD, LEFT INTO JABULA ROAD AND DZO ROAD.
12.3	22060A22060A00054664 - FROM EMTSHEBENI TAXI RANK USING ROUTE TO M25 EMTSHEBHENI TAXI RANK AND TO AREAS DESCRIBED ABOVE TO TONGAAT TAXI RANK PROCEED ALONG NTOKOZO ROAD, RIGHT MUSA ROAD, RIGHT MALANDELA ROAD, INTO HANSLET ROAD, RIGHT ABERDARE DRIVE, RIGHT PHOENIX HIGHWAY, PASS MAHATMA GHANDI MEMORIAL HOSPITAL LEFT R102, TURN RIGHT PHOENIX HIGHWAY, LEFT R102, RIGHT INANDA ROAD, LEFT IRELAND STREET, DROP OFF AT VERULAM TAXI RANK, TURN AROUND AT THE RANK AND PROCEED ON INELAND STREET, RIGHT INANDA, RIGHT R102, LEFT INTO MRKET LANE AND PROCEED TO TONGAAT TAXI RANK AND RETURN BACK ON THE SAME ROUTE TO VERULAM TAXI RANK PROCEED ALONG NTOKOZO ROAD, RIGHT MUSA ROAD, RIGHT MALANDELA ROADD, RIGHT INTO M25 ALONG M25, LEFT INTO R102, TURN RIGHT PHOENIX HIGHWAY, LEFT INTO R102, RIGHT INANDA ROAD, LEFT TURN IRELAND STREET DROP OFF AT VERULAM TAXI RANK AND RETURN THE SAME ROUTE.			
12.4	FROM EMTSHEE ROUTE. FROM E		ALMEY MAIN	USE ROAD UNTIL EMEPHINI DAM AND RETURN BACK ON THE SAME INTERSECTION P138 AND MOLWENI ROAD AT GWALA'S HOUSE

		transport Department: Transport Province of KwaZulu-Natal		GAZETTE LGKZNG35-2023-NOV REGION: ALL
1)	Application Nur	nber: APP0166254	2)	Gazette Number: LGKZNG35-2023-NOV
3)	Applicant: SN N ID NO. 81052754 Association: IN/		4)	Applicant Address: 25 DUNBAR ROAD MAYVILLE DURBAN 4091
5)	Existing Licence ID NO. 91061055	e Holder: A HAFFEJEE 520080	6)	Existing Licence Holder Address: 8 120057 STREET INANDA CONGO 4310
7)	Type of applicat	ion: NORMAL TRANSFER	8)	Operating Licence Number: LGKZN1403000994
9)	Vehicle Type: M	INIBUS	10)	1 X 15 (SEATED) + 0 (STANDING)
11)	Region: GREAT	ER NORTH		
12.1		0054647 - EMTSHEBHENI TO KWA-MASHU CROSSROAD BENI TAXI, RIGHT ALONG M25, RIGHT MALANDELA RO/		CROSSROADS TAXI RANK.
12.2	22060A22060A00054664 - FROM EMTSHEBENI TAXI RANK USING ROUTE TO M25 EMTSHEBHENI TAXI RANK AND TO AREAS DESCRIBED ABOVE TO TONGAAT TAXI RANK PROCEED ALONG NTOKOZO ROAD, RIGHT MUSA ROAD, RIGHT MALANDELA ROAD, INTO HANSLET ROAD, RIGHT ABERDARE DRIVE, RIGHT PHOENIX HIGHWAY, PASS MAHATMA GHANDI MEMORIAL HOSPITAI LEFT R102, TURN RIGHT PHOENIX HIGHWAY, LEFT R102, RIGHT INANDA ROAD, LEFT IRELAND STREET, DROP OFF AT VERULAM TAXI RANK, TURN AROUND AT THE RANK AND PROCEED ON IRELAND STREET, RIGHT INANDA, RIGHT R102, LEFT INTO MARKET LANE AND PROCEED TO TONGAAT TAX RANK AND RETURN BACK ON THE SAME ROUTE TO VERULAM TAXI RANK PROCEED ALONG NTOKOZO ROAD, RIGHT MUSA ROAD, RIGHT MALANDELA ROAD, RIGHT INTO M25 ALONG M25, LEFT INTO R102, TURN RIGHT PHOENIX HIGHWAY, LEFT INTO R102, RIGHT INANDA ROAD, LEFT TURN IRELAND STREET DROP OFF AT VERULAM TAXI RANK AND RETURN THE SAME ROUTE.			

		transport Department: Transport Province of KwaZulu-Natal		GAZETTE LGKZNG35-2023-NOV REGION: ALL
1)	Application Nur	nber: APP0166228	2)	Gazette Number: LGKZNG35-2023-NOV
3)	Applicant: MA M ID NO. 6608105	ITHIYA	4)	Applicant Address: WARD 19 HLOMANTETHE RESIDENCE 4342
5)	Existing Licenc ID NO. NOT APP	9 Holder: NOT APPLICABLE PLICABLE	6)	Existing Licence Holder Address: NOT APPLICABLE
7)	Type of applicat	ion: NEW OPERATING LICENCE	8)	Operating Licence Number: LKNKZN0145282
9)	Vehicle Type: M		0, 10)	1 X 9-16 (SEATED) + 0 (STANDING)
11)	Region: GREAT	ERNORTH		
12.1	FROM IRELAND RIGHT INTO SH DUIKER ROAD, TURN AROUND, OR FROM IRELAND P100, TURN LEF RIGHT INTO LAF	ALIMAR ROAD, TURN LEFT INTO CEMETARY ROAD, LEFT LEFT INTO NYALA ROAD, RIGHT INTO LARSON ROAD, BE AND BACK TO P100 AND RETURN TO VERULAM TAXI RA STREET TAXI RANK PROCEED TO BP GARAGE, TURN RI T INTO NEW GLASGLOW ROAD BECOMING LARSON RO/ SON ROAD BECOMING NEW GLASGLOW ROAD, TURN L	P100, LEFT COMING NE NK ON THE IGHT INTO IN AD, TURN LE LEFT P100, T	IANDA ROAD, AT ROBOT TURN RIGHT INTO R102, TURN LEFT INTO FT INTO DUIKER ROAD, TURN LEFT INTO NYALA ROAD, TURN JRN LEFT INTO PARK STATION ROAD, TURN AROUND ON STATION
12.2		CK TO P100 AND RETURN TO VERULAM TAXI RANK ON T 0047627 - VERULAM - NDWEDWE MISSION	HE SAME RO	DUTE.
12.2	FROM IRELAND ROAD, TURN LE LEFT D1514, TU OR FROM IRELAND PASS CANELAN	STREET TAXI RANK PROCEED TO ROBOT, TURN RIGHT FT AT CEMETARY ROAD, TURN LEFT AT P100, PASS CAN RN AROUND AT D1570 AND RETURN TO VERLAM ON THI STREET TAXI RANK PROCEED TOWARDS BP GARAGE,	NELANDS, CO E SAME ROU TURN RIGHT	STREET, AT THE FOURWAY STOP TURN RIGHT INTO SHALIMAR DTTONLANDS, NDWEDWE COURT, NDWEDWE TAXI RANK, TURN TE. INTO INANDA ROAD, TURN RIGHT INTO R102, TURN LEFT AT P100, IN LEFT D1514, TURN AROUND AT D1570, AND RETURN TO
12.3	FROM NDWEDW COTTONLANDS IRELAND STREE JOINING M41 EI TURN LEFT GRE ALTERNATIVE FROM M41, TUR PRINCE EDWAR NDWEDWE COL TURN LEFT INT RIGHT M4 AND	T, TURN AROUND AT THE RANK AND PROCEED STRAIG THER TURN LEFT INTO N2 SOUTHBOUND, LEFT NORTH (Y STREET, TURN RIGHT PRINCE EDWARD STREET AND N LEFT M4, JOINING STANGER STREET, TURN RIGHT IN D STREET AND RANK3.2.FROM NDWEDWE MISSION ON RT, COTTONLANDS, CANELANDS, TURN RIGHT INTO CE D IRELAND STREET, TURN AROUND AT THE RANK AND F FROM M4 SAME AS 3.1.	OMING SHA HT ON IREL/ COAST ROAI RANK TO ORDINAN D1514, TURI METARY RC	, PASS NDWEDWE TAXI RANK, NDWEDWE COURT, IMAR ROAD, TURN LEFT, PASS MOSS STREET, TURN LEFT INTO ND STREET, TURN RIGHT INTO INANDA ROAD, TURN LEFT R102, D BECOMING UMGENI ROAD, TURN RIGHT LEOPOLD STREET, ICE ROAD, TURN LEFT INTO GREY STREET, TURN RIGHT INTO N LEFT P100, PROCEED STRAIGHT TO NDWEDWE TAXI RANK, AD BECOMING SHALIMAR ROAD, TURN LEFT INTO MOSS STREET, RAIGHT ON IRELAND STREET, JOINING OLD MAIN ROAD (M27),
12.4	FROM IRELAND INTO SHALIMAR TO TONGAAT TA FROM IRELAND	BECOMING CEMETARY ROAD, TURN RIGHT INTO P100, XXI RANK AND RETURN VIA THE SAME ROUTE.	TURN LEFT	I RIGHT INTO MOSS STREET AT FOUR WAY STOP, TURN RIGHT INTO R102, PROCEED TO TONGAAT, TURN LEFT TO MARKET LANE ITO INANDA ROAD, AT THE ROBOT, TURN RIGHT INTO R102 AND TURN VIA THE SAME ROUTE.
12.5	5.1. FROM IRELA SHALIMAR ROA RIGHT INTO BAI 5.2.FROM IRELA 5.1.5.3.FROM IR	D, JOINING CEMETARY ROAD, TURN RIGHT INTO P100, T .COM STREET AND RANK AT MARKET PLAZA AND RETUI ND STREET TAXI RANK PROCEED TOWARDS BP GARAG	URN LEFT R RN VIA THE BE, TURN RIC RDS BP GAR	GHT INTO INANDA ROAD, TURN RIGHT R102, FROM R102 SAME AS AGE, JOINING OLD MIAN ROAD (M27), TURN LEFT N2, TURN LEFT
12.6	FROM IRELAND SHALIMAR ROA (P530), JOINING FROM IRELAND INTO P100, TUR	D, TURN LEFT INTO CEMETARY ROAD, TURN LEFT INTO P239, TURN AROUND AT THE DAM'S GATE AND RETURN STREET TAXI RANK PROCEED TO BP GARAGE, TURN RI	P100, TURN TO VERULA IGHT INTO IN	RIGHT INTO MOSS STREET, AT FOURWAY STOP, TURN RIGHT INTO LEFT INTO NEW GLASGOW ROAD BECOMING LARSON ROAD M TAXI RANK ON THE SAME ROUTE.OR JANDA ROAD, AT THE ROBOT TURN RIGHT INTO R102, TURN LEFT J), JOINING P239, TURN AROUND AT THE DAM'S GATE AND
12.7	FROM IRELAND INTO SHALIMAR SCHOOL, TURN FROM IRELAND	ROAD JOINING CEMETARY ROAD, TURN RIGHT P100, S AROUND AT D575 AND RETURN TO VERULAM TAXI RAN STREET TAXI RANK PROCEED STRAIGHT TO BP GARAG	TRAIGHT TO K ON THE SA E, TURN RIC	RIGHT INTO MOSS STREET, AT FOUR WAY STOP, TURN RIGHT JOIN WICK STREET (P99), PASSING BARRS FLAT, UMDLOTI AME ROUTE. HT INTO INANDA ROAD, TURN RIGHT INTO R102, TURN RIGHT) AT D575 AND RETURN TO VERULAM TAXI RANK ON THE SAME
12.8	FROM IRELAND INTO SHALIMAR ROUTEFROM IR P100, TURN LEF	ROAD, TURN LEFT INTO CEMETARY ROAD, TURN LEFT ELAND STREET TAXI RANK PROCEED STRAIGHT TO BP T L368 AND RETURN TO VERULAM TAXI RANK ON THE S	P100, TURN GARAGE, TL	JRN RIGHT INTO MOSS STREET, AT FOUR WAY STOP TURN RIGHT LEFT L368 AND RETURN TO VERULAM TAXI RANK ON THE SAME JRN RIGHT INTO INANDA ROAD, TURN RIGHT R102, TURN LEFT
12.9	FROM IRELAND JOINING MISSIC		OMING ESTL	RIGHT INTO MOSS STREET, TURN RIGHT INTO RUSSOM STREET, IARY DRIVE, TURN LEFT INTO RUSSOM STREET, TURN LEFT INTO KI RANK.

		transport Department: Transport Province of KwaZulu-Nat	al	GAZETTE LGKZNG35-2023-NOV REGION: ALL	/
12.10	FROM IRELAND SHALIMAR ROAI TO JOIN D1515, RIGHT INTO CEI VERULAM TAXI FROM IRELAND TURN LEFT EITH	D, TURN LEFT INTO CEMETARY ROA TURN RIGHT INTO P713, TURN LEFT METARY ROAD, JOINING SHALIMAR F RANK. STREET TAXI RANK PROCEED STRA ER AT D1601, D1574, ANOTHER LEF PROCEED ON P100 AND TURN RIGH	DBOT AT MOSS STREET, TURN RIGHT , TURN LEFT P100, TURN LEFT EITHE P100, TURN AROUND AT THE NDWED IOAD, TURN LEFT INTO MOSS STREET IGHT UP TO BP GARAGE, TURN RIGHT AT D1600 AND D1600 TO JOIN D1515,	INTO MOSS STREET, AT FOUR WAY STOP TI R AT D1601, D1574 (ANOTHER LEFT AT D160 WE TAXI RANK ON P100, PROCEED ON P100 , TURN LEFT INTO IRELAND STREET AND RA INTO INANDA ROAD, TURN RIGHT R102, TUI TURN RIGHT P713, TURN AROUND AT THE N D, TURN LEFT INTO IRELAND STREET TAXI R	0) AND D1600 AND TURN ANK AT THE RN LEFT P100, NDWEDWE TAXI
12.11	FROM NDWEDW JOINING SHALIM TURN LEFT M41 SAME ROUTE. FROM NDWEDW	IAR ROAD, TURN LEFT INTO MOSS S , TURN LEFT AT UMHLANGA ROCKS /E TAXI RANK PROCEED STRAIGHT (IN P100, PASSING MAVELA, COTTONL TREET, TURN RIGHT INTO IRELAND S' DRIVE, TURN LEFT AT RIDGE ROAD, IN IN P100, PASSING MAVELA, COTTONL	ANDS, CANELANDS, TURN RIGHT CEMETAR' TREET, JOINING OLD MAIN ROAD (M27), TUR ITO UMHLANGA ROCKS TAXI RANK AND RET ANDS, CANELANDS, TURN RIGHT R102, JOIN TAXI RANK AND RETURN VIA THE SAME ROI	IN RIGHT N2, FURN VIA THE
12.12	FROM IRELAND RUSSOM STREE NEAR UMDLOTI STREET TAXI RA	ET, TURN RIGHT INTO TODD STREET RIVER BRIDGE, TURN AROUND AT T ANK, PROCEED STRAIGHT, TURN RIC	BECOMING P98, TURN RIGHT P521, T HE SETTLEMENT AND RETURN TO VE HT INTO TODD STREET, BECOMING P	INTO MOSS STREET, AT FOURWAY STOP, T URN LEFT INTO UMFOLOSI SETTLEMENT, AC RLAM TAXI RANK ON THE SAME ROUTE. FRC 98, TURN RIGHT PS21, TURN LEFT INTO UMF NT AND RETURN TO VERULAM TAXI RANK O	CCESS ROAD DM IRELAND FOLOSI
12.13	FROM IRELAND SHALIMAR ROAI TO VERULAM TA INANDA ROAD,	D, TURN LEFT AT CEMETARY ROAD, AXI RANK ON THE SAME ROUTE. FRO	TURN LEFT AT P100, TURN RIGHT D16 M IRELAND STREET TAXI RANK, PROC	INTO MOSS STREET, AT FOURWAY STOP, T 53, TURN LEFT D865, TURN AROUND AT D86 ZEED STRAIGHT UP TO BP GARAGE, TURN R 1665, TURN AROUND AT D864 AND RETURN TO	4 AND RETURN RIGHT INTO
12.14	FROM IRELAND LEFT N2 SOUTH	BOUND, LEFT INTO INANDA ROAD / I	IMGENI ROAD, OFF-RAMP, STRAIGHT	TINTO INANDA ROAD, TURN LEFT R102, JOIN INTO UMGENI SERVICE ROAD, TURN RIGHT RANK, RETURN BACK TO VERULAM TAXI RA	INTO UMGENI

	transport Department: Transport Province of KwaZulu-Natal		GAZETTE LGKZNG35-2023-NOV REGION: ALL
1)	Application Number: APP0164871	2)	Gazette Number: LGKZNG35-2023-NOV
3)	Applicant: PN MHLONGO ID NO. 8312121242086 Association: SINAMUVA TAXI ASSOCIATION	4)	Applicant Address: 33 EBONY DRIVE DURBAN NORTH 4051
5)	Existing Licence Holder: WM MHLONGO ID NO. 6102105564080	6)	Existing Licence Holder Address: 33 EBONY DRIVE GLEN ANIL 4051
7)	Type of application: DECEASED TRANSFER	8)	Operating Licence Number: LGKZN1403000451
9)	Vehicle Type: MINIBUS	10)	1 X 14 (SEATED) + 0 (STANDING)
11)	Region: GREATER NORTH		
12.2	FROM KWAMASHU HOSTEL TURN LEFT INTO MUSA ROAD AND RIGHT PHOENIX & VERULAM TURN OFF, PROCEED ALONG AND TURN RIGHT LEFT INTO NORTH COAST ROAD AND THEN RIGHT INTO ARDROSSAN RETURN ALONG THE FORWARD ROUTE IN REVERSE. 2206S92206U800053718 - KWAMASHU HOSTEL TAXI RANK TO SIBAYA FROM KWAMASHU HOSTEL TAXI RANK TURN LEFT INTO MUSA ROAD HIGHWAY, AT N2 FREEWAY BRIDGE TURN LEFT INTO N2 FREEWAY N DRIVE AND TURN RIGHT INTO SIBAYA CASINO TAXI RANK AND RETU	INTO OLD NC I ROAD AND T/ CASINO & ANE THEN RIGHT I ORTHBOUND. RN ALONG FOI	NRTH COAST ROAD AND DRIVE STRAIGHT ALONG THE ROAD, TURN AKE AN IMMEDIATE LEFT INTO REDHILL RAILWAY STATION AND D RETURN. NTO MALANDELA ROAD AND RIGHT INTO M25 KWAMASHU AND PROCEED ALONG N2 FREEWAY, TURN LEFT INTO SIBAYA RWARD ROUTE IN REVERSE.
12.3	2206S92206RK00053716 - KWAMASHU HOSTEL TO PINETOWN VIA NE FROM KWAMASHU HOSTEL TAXI RANK TURN LEFT INTO MUSA ROAD WHICH LEADS STRAIGHT INTO THE RESIDENTIAL AREA AND RETURN BACKWARDS THEN TURN LEFT INTO MALANDELA ROAD, AND JOIN M TURN LEFT AT INANDA ROAD OFF RAMP, PROCEED STRAIGHT INTO O PROCEED STRAIGHT AND TURN LEFT INTO M32 THEN RIGHT INTO D TURN RIGHT INTO M19 ST JOHN?S AVENUE AND TURN RIGHT INTO O AND FINALLY LEFT INTO HILL STREET TAXI RANK .RETURN ROUTE:FROM PINETOWN TAXI RANK TURN LEFT INTO AND CONTINUE ALONG AND TURN LEFT INTO M19 PASS ST JOHN?S AVEN FORWARD ROUTE.	THEN RIGHT I N ALONG THE : 125 AT N2 FRE JMGENI ROAD AIR ATHOLL R LD MAIN ROAD ERSON STREE	NTO MALANDELA ROAD AND RIGHT INTO HAYFIELDS ROAD, SAME ROAD (HAYFIELDS ROAD). EWAY BRIDGE TURN RIGHT INTO N2 FREEWAY SOUTH BOUND. AND TURN RIGHT TOWARDS M19 WESTVILLE NORTH DIRECTION. IOAD. CONTINUE ALONG AND TURN LEFT INTO SHEPSTONE ROAD. D, LEFT INTO MOODIE STREET AND THEN RIGHT INTO HILL STREET T AND LEFT INTO M31 OLD MAIN ROAD THEN LEFT INTO M13.
12.4	KZPRERC2844168 - 3.1. SINAMUVA TO KWA-MASHU FROM SINAMUVA TAXI RANK AT KWA-MASHU HOSTEL (CNR MUSA/ N' GRAVEL ROAD (PICK UP/ DROP PASSENGERS), LEFT INTO DUMISANI ROAD (PICK UP/ DROP PASSENGERS), RETURN ALONG SWAN ROAD, M25 AND TURN RIGHT INTO NORTH COAST ROAD, RIGHT INTO PRINC COROBRICK ROAD, LEFT ONTO QUEEN NANDI DRIVE (PICK UP/ DROF RETURN BACK ALONG QUEEN NANDI DRIVE, TURN RIGHT INTO DUMIN PASSENGERS), RIGHT ONTO AND ALONG NTOKOZO ROAD TO RANK./ ALTERNATIVE ROUTE FROM SINAMUVA TAXI RANK AT KWAMASHU HOSTEL TAXI RANK (CNI GRAVEL ROAD (PICK UP/ DROP PASSENGERS), LEFT INTO DUMISANI MAKHAYE ROAD. LEFT INTO QUEEN NANDI DRIVE (NO PICK-UP PASS	MAKHAYE RO LARK ROAD, L CE MHLANGAN P PASSENGER SANI MAKHAY AT KWAMASHI R MUSA/ NTOK MAKHAYE, RIG	AD, LEFT INTO LARK ROAD, INTO SWAN ROAD, INTO FLAMINGO LEFT INTO DUMISANI MAKHAYE ROAD, RIGHT ONTO M25, ALONG IA ROAD, ALONG PRINCE MHLANGANA ROAD AND JOIN S), ALONG QUEEN NANDI DRIVE, OPPOSITE (BMW DEALERSHIP) E ROAD, LEFT ONTO UNNAMED GRAVEL ROAD (PICK UP/DROP J HOSTEL. (OZO ROAD), INTO ALONG NTOKOZO ROAD, LEFT INTO UNNAMED SHT INTO AVOCA HILL DRIVE, TURN RIGHT INTO DUMISANI

		transport Department: Transport Province of KwaZulu-Natal		GAZETTE LGKZNG35-2023-NOV REGION: ALL
1)	Application Nur	nber: APP0166738	2)	Gazette Number: LGKZNG35-2023-NOV
3)	Applicant: MA N ID NO. 6608105	ITHIYA	2) 4)	Applicant Address: 412 NORKEM PARK KEMPTON PARK JHB GAUTENG 1618
5)	Existing Licence ID NO. NOT APP	e Holder: NOT APPLICABLE PLICABLE	6)	Existing Licence Holder Address: NOT APPLICABLE
7) 9) 11)	Type of applicat Vehicle Type: M Region: GREAT		8) 10)	Operating Licence Number: LKNKZN0145278 1 X 9-16 (SEATED) + 0 (STANDING)
12.1	2206U22206U20 FROM IRELAND RIGHT INTO SH/ DUIKER ROAD, I TURN AROUND, OR FROM IRELAND P100, TURN LEF RIGHT INTO LAF	0047626 - VERULAM TO CANELANDS STREET TAXI RANK, PROCEED TO ROBOT AT MOSS STF ALIMAR ROAD, TURN LEFT INTO CEMETARY ROAD, LEFT LEFT INTO NYALA ROAD, RIGHT INTO LARSON ROAD, BE AND BACK TO P100 AND RETURN TO VERULAM TAXI RA STREET TAXI RANK PROCEED TO BP GARAGE, TURN RI T INTO NEW GLASGLOW ROAD BECOMING LARSON RO'	P100, LEFT COMING NE NK ON THE GHT INTO IN AD, TURN LE EFT P100, T	IANDA ROAD, AT ROBOT TURN RIGHT INTO R102, TURN LEFT INTO FT INTO DUIKER ROAD, TURN LEFT INTO NYALA ROAD, TURN URN LEFT INTO PARK STATION ROAD, TURN AROUND ON STATION
12.2	2206U22206U20 FROM IRELAND ROAD, TURN LE LEFT D1514, TUI OR FROM IRELAND PASS CANELAN	0047627 - VERULAM - NDWEDWE MISSION STREET TAXI RANK PROCEED TO ROBOT, TURN RIGHT FT AT CEMETARY ROAD, TURN LEFT AT P100, PASS CAN RN AROUND AT D1570 AND RETURN TO VERLAM ON THE STREET TAXI RANK PROCEED TOWARDS BP GARAGE, 1	INTO MOSS NELANDS, C E SAME ROL FURN RIGHT	STREET, AT THE FOURWAY STOP TURN RIGHT INTO SHALIMAR DTTONLANDS, NOWEDWE COURT, NDWEDWE TAXI RANK, TURN
12.3	FROM NDWEDW COTTONLANDS IRELAND STREE JOINING M41 EI TURN LEFT GRE ALTERNATIVE FROM M41, TUR PRINCE EDWAR NDWEDWE COL TURN LEFT INTC	ET, TURN AROUND AT THE RANK AND PROCEED STRAIG THER TURN LEFT INTO N2 SOUTHBOUND, LEFT NORTH O EY STREET, TURN RIGHT PRINCE EDWARD STREET AND IN LEFT M4, JOINING STANGER STREET, TURN RIGHT IN' D STREET AND RANK3.2.FROM NDWEDWE MISSION ON IRT, COTTONLANDS, CANELANDS, TURN RIGHT INTO CE	OMING SHA HT ON IREL COAST ROA RANK TO ORDINAI D1514, TURI METARY RO	, PASS NDWEDWE TAXI RANK, NDWEDWE COURT, LIMAR ROAD, TURN LEFT, PASS MOSS STREET, TURN LEFT INTO AND STREET, TURN RIGHT INTO INANDA ROAD, TURN LEFT R102, D BECOMING UMGENI ROAD, TURN RIGHT LEOPOLD STREET, ICE ROAD, TURN LEFT INTO GREY STREET, TURN RIGHT INTO N LEFT P100, PROCEED STRAIGHT TO NDWEDWE TAXI RANK, AD BECOMING SHALIMAR ROAD, TURN LEFT INTO MOSS STREET, RAIGHT ON IRELAND STREET, JOINING OLD MAIN ROAD (M27),
12.4	FROM IRELAND INTO SHALIMAR TO TONGAAT TA FROM IRELAND	BECOMING CEMETARY ROAD, TURN RIGHT INTO P100, AXI RANK AND RETURN VIA THE SAME ROUTE.	TURN LEFT	I RIGHT INTO MOSS STREET AT FOUR WAY STOP, TURN RIGHT INTO R102, PROCEED TO TONGAAT, TURN LEFT TO MARKET LANE ITO INANDA ROAD, AT THE ROBOT, TURN RIGHT INTO R102 AND TURN VIA THE SAME ROLITE
12.5	2206U222027Q1 5.1. FROM IREL/ SHALIMAR ROA RIGHT INTO BAI 5.2.FROM IRELA 5.1.5.3.FROM IR	0047630 - VERULAM TO STANGER ND STREET TAXI RANK PROCEED TO ROBOTS AT MOS D, JOINING CEMETARY ROAD, TURN RIGHT INTO P100, T .COM STREET AND RANK AT MARKET PLAZA AND RETUI ND STREET TAXI RANK PROCEED TOWARDS BP GARAG	S STREET, T 'URN LEFT F RN VIA THE E, TURN RIG RDS BP GAR	URN RIGHT INTO MOSS STREET AT FOUR WAY STOP, TURN RIGHT 1/02, TURN LEFT INTO CHIEF ALBERT LUTHULI STREET, TURN SAME AS ABOVE 3HT INTO INANDA ROAD, TURN RIGHT R102, FROM R102 SAME AS AGE, JOINING OLD MIAN ROAD (M27), TURN LEFT N2, TURN LEFT
12.6	FROM IRELAND SHALIMAR ROA (P530), JOINING FROM IRELAND INTO P100, TUR	D, TURN LEFT INTO CEMETARY ROAD, TURN LEFT INTO P239, TURN AROUND AT THE DAM'S GATE AND RETURN STREET TAXI RANK PROCEED TO BP GARAGE, TURN RI	P100, TURN TO VERUL GHT INTO IN	RIGHT INTO MOSS STREET, AT FOURWAY STOP, TURN RIGHT INTO LEFT INTO NEW GLASGOW ROAD BECOMING LARSON ROAD AM TAXI RANK ON THE SAME ROUTE.OR JANDA ROAD, AT THE ROBOT TURN RIGHT INTO R102, TURN LEFT D), JOINING P239, TURN AROUND AT THE DAM'S GATE AND
12.7	FROM IRELAND INTO SHALIMAR SCHOOL, TURN FROM IRELAND	ROAD JOINING CEMETARY ROAD, TURN RIGHT P100, S AROUND AT D575 AND RETURN TO VERULAM TAXI RANI STREET TAXI RANK PROCEED STRAIGHT TO BP GARAG	TRAIGHT TO K ON THE S. E, TURN RIO	RIGHT INTO MOSS STREET, AT FOUR WAY STOP, TURN RIGHT JOIN WICK STREET (P99), PASSING BARRS FLAT, UMDLOTI AME ROUTE. SHT INTO INANDA ROAD, TURN RIGHT INTO R102, TURN RIGHT D AT D575 AND RETURN TO VERULAM TAXI RANK ON THE SAME
12.8	FROM IRELAND INTO SHALIMAR ROUTEFROM IR	ROAD, TURN LEFT INTO CEMETARY ROAD, TURN LEFT	P100, TURN GARAGE, TI	JRN RIGHT INTO MOSS STREET, AT FOUR WAY STOP TURN RIGHT LEFT L368 AND RETURN TO VERULAM TAXI RANK ON THE SAME JRN RIGHT INTO INANDA ROAD, TURN RIGHT R102, TURN LEFT
12.9	FROM IRELAND JOINING MISSIC		OMING ESTU	RIGHT INTO MOSS STREET, TURN RIGHT INTO RUSSOM STREET, JARY DRIVE, TURN LEFT INTO RUSSOM STREET, TURN LEFT INTO XI RANK.

		transport Department: Transport Province of KwaZulu-Nat	al	GAZETTE LGKZNG35-2023-NOV REGION: ALL
12.10	FROM IRELAND 3 SHALIMAR ROAD TO JOIN D1515, 1 RIGHT INTO CEM VERULAM TAXI F FROM IRELAND 3 TURN LEFT EITH), TURN LEFT INTO CEMETARY ROA TURN RIGHT INTO P713, TURN LEFT METARY ROAD, JOINING SHALIMAR I RANK. STREET TAXI RANK PROCEED STRA ER AT D1601, D1574, ANOTHER LEF PROCEED ON P100 AND TURN RIGH	INTAPHUKA / SMAMANE OBOT AT MOSS STREET, TURN RIGHT INTO MOSS : D, TURN LEFT P100, TURN LEFT EITHER AT D1601, P100, TURN AROUND AT THE NDWEDWE TAXI RAN ROAD, TURN LEFT INTO MOSS STREET, TURN LEFT NGHT UP TO BP GARAGE, TURN RIGHT INTO INAND T AT D1600 AND D1600 TO JOIN D1515, TURN RIGHT T R102, TURN LEFT INTO INANDA ROAD, TURN LEFT	D1574 (ANOTHER LEFT AT D1600) AND D1600 IK ON P100, PROCEED ON P100 AND TURN INTO IRELAND STREET AND RANK AT THE VA ROAD, TURN RIGHT R102, TURN LEFT P100, T P713, TURN AROUND AT THE NOWEDWE TAXI
12.11	FROM NDWEDW JOINING SHALIM TURN LEFT M41, SAME ROUTE. FROM NDWEDW	AR ROAD, TURN LEFT INTO MOSS S TURN LEFT AT UMHLANGA ROCKS E TAXI RANK PROCEED STRAIGHT (, ROCKS ON P100, PASSING MAVELA, COTTONLANDS, CANEI STREET, TURN RIGHT INTO IRELAND STREET, JOINI DRIVE, TURN LEFT AT RIBGE ROAD, INTO UMHLAN ON P100, PASSING MAVELA, COTTONLANDS, CANEI RIDGE ROAD INTO UMHLANGA ROCKS TAXI RANK A	ING OLD MAIN ROAD (M27), TURN RIGHT N2, IGA ROCKS TAXI RANK AND RETURN VIA THE LANDS, TURN RIGHT R102, JOINING M41, TURN
12.12	FROM IRELAND RUSSOM STREE NEAR UMDLOTI I STREET TAXI RA	T, TURN RIGHT INTO TODD STREET RIVER BRIDGE, TURN AROUND AT T NK, PROCEED STRAIGHT, TURN RIC	ROBOT AT MOSS STREET, TURN RIGHT INTO MOSS , BECOMING P98, TURN RIGHT P521, TURN LEFT IN HE SETTLEMENT AND RETURN TO VERLAM TAXI R 3HT INTO TODD STREET, BECOMING P98, TURN RIG SE), TURN AROUND AT THE SETTLEMENT AND RETU	TO UMFOLOSI SETTLEMENT, ACCESS ROAD ANK ON THE SAME ROUTE. FROM IRELAND GHT P521, TURN LEFT INTO UMFOLOSI
12.13	FROM IRELAND SHALIMAR ROAD TO VERULAM TA INANDA ROAD, T), TURN LEFT AT CEMETARY ROAD, XI RANK ON THE SAME ROUTE. FRO	ROBOT AT MOSS STREET, TURN RIGHT INTO MOSS TURN LEFT AT P100, TURN RIGHT D1653, TURN LEI DM IRELAND STREET TAXI RANK, PROCEED STRAIG 100, TURN RIGHT D1653, TURN LEFT D865, TURN AR	FT D865, TURN AROUND AT D864 AND RETURN GHT UP TO BP GARAGE, TURN RIGHT INTO
12.14	FROM IRELAND	BOUND, LEFT INTO INANDA ROAD / I	NGHT UP TO BP GARAGE, TURN RIGHT INTO INAND UMGENI ROAD, OFF-RAMP, STRAIGHT INTO UMGEN RN LEFT INTO ANDERSON ROAD AND RANK, RETU	I SERVICE ROAD, TURN RIGHT INTO UMGENI

		transport Department: Transport Province of KwaZulu-Natal		GAZETTE LGKZNG35-2023-NOV REGION: ALL	
	Annelis etiene Norm				
1) 3)	Applicant: PN M ID NO. 83121212 Association: SII		2) 4)	Gazette Number: LGKZNG35-2023-NOV Applicant Address: 33 EBONY DRIVE DURBAN NORTH 4051 Existing Licence Holder Address:	
5)	ID NO. 6102105		6)	33 EBONY DRIVE GLEN ANIL 4051	
7)	Type of applicat LICENCE	tion: DECEASED TRANSFER AND NEW OPERATING	8)	Operating Licence Number: LGKZN1403001794	
9) 11)	Vehicle Type: M Region: GREAT		10)	1 X 14 (SEATED) + 0 (STANDING)	
12.1					
12.2	FROM THE COR BRIDGE AND TU OR CONTINUE A UMGENI ROAD. AND JOIN QUEE STRAIGHT UP A ROUTE:FROM R STRAIGHT AND ROUTE.(B) OR FREEWAY. AT E	IRN RIGHT AND JOIN N2 FREEWAY AND THEN DRIVE ALONK LONG NORTH COAST ROAD. TURN LEFT AT UMGENI BRIDC PASS DURBAN STATION STILL TRAVELLING THE SAME ROI N STREET THEN DRIVE STRAIGHT UNTIL TURNING RIGHT I ND TURN RIGHT INTO WARWICK AVENUE THEN TURN LEFT ANK NO.253 WARWICK AVENUE TURN LEFT INTO WARWICK TURN LEFT INTO ALBERT STREET, THEN RIGHT INTO UMGI TURN RIGHT INTO MARKET ROAD THEN RIGHT INTO LEOP	G TOWAF GE AND F JTE AND NTO RUS INTO TH AVENU ENI ROAI OLD STR	5 ON RAMP THEN PROCEED ALONG M25 PASS THE N2 FREEWAY RDS DURBAN USING AN APPROVED ROUTE OF THE ASSSOCIATION FOLLOW THE DIRECTION TO R102 CITY CENTRE ROUTE AND JOIN THEN EITHER: (A) PROCEED TO SOLDIERS WAY AND TURN RIGHT SELL STREET (B) OR TURN RIGHT INTO LEOPOLD STREET DRIVE HE MINIBUS TAXI RANK NO 253 WARWICK AVENUE. RETURN E THEN RIGHT INTO ALICE STREET, THEN EITHER: (A) DRIVE O AND THEN DRIVE BACKWARDS USING THE SAME FORWARD EET AND JOIN CONONGATE ROAD THEN PROCEED ON TO N3 LEFT INTO M25 AND LEFT AGAIN INTO MALANDELA ROAD THEN	
12.3					
12.4	FROM KWAMAS HIGHWAY. AT N	0053718 - KWAMASHU HOSTEL TAXI RANK TO SIBAYA CASII HU HOSTEL TAXI RANK TURN LEFT INTO MUSA ROAD THED 2 FREEWAY BRIOGE TURN LEFT INTO N2 FREEWAY NORTH N RIGHT INTO SIBAYA CASINO TAXI RANK AND RETURN AL	N RIGHT I IBOUND.	NTO MALANDELA ROAD AND RIGHT INTO M25 KWAMASHU AND PROCEED ALONG N2 FREEWAY, TURN LEFT INTO SIBAYA	
12.5	FROM KWAMAS	0053716 - KWAMASHU HOSTEL TO PINETOWN VIA NEW GE HU HOSTEL TAXI RANK TURN LEFT INTO MUSA ROAD THEN TRAIGHT INTO THE RESIDENTIAL AREA AND RETURN ALO	N RIGHT I	INTO MALANDELA ROAD AND RIGHT INTO HAYFIELDS ROAD,	
	BACKWARDS THEN TURN LEFT INTO MALANDELA ROAD, AND JOIN M25 AT N2 FREEWAY BRIDGE TURN RIGHT INTO N2 FREEWAY SOUTH BOUND. TURN LEFT AT INANDA ROAD OFF RAMP, PROCEED STRAIGHT INTO UMGENI ROAD AND TURN RIGHT TOWARDS M19 WESTVILLE NORTH DIRECTION PROCEED STRAIGHT AND TURN LEFT INTO M32 THEN RIGHT INTO BLAIR ATHOLL ROAD. CONTINUE ALONG AND TURN LEFT INTO M32 THEN RIGHT INTO BLAIR ATHOLL ROAD, LEFT INTO MODIE STREET AND THEN RIGHT INTO HILL STREI AND FINALLY LEFT INTO M12 THEN RIGHT INTO OLD MAIN ROAD, LEFT INTO MODIE STREET AND THEN RIGHT INTO HILL STREI AND FINALLY LEFT INTO HILL STREET TAXI RANK				
		NG AND TURN LEFT INTO M19 PASS ST JOHN?S AVENUE AN		T AND LEFT INTO M31 OLD MAIN ROAD THEN LEFT INTO M13. INUE ALONG BACK TO THE STARTING POINT USING THE SAME	
12.6	FROM KWAMAS WHICH LEADS S MALANDELA RC PROCEED RIGH ROAD AND JOIN	STRAIGHT INTO MOUNT ROYAL RESIDENTIAL AREA. AND RE NAD, AND JOIN M25 AND AT N2 FREEWAY BRIDGE TURN RIG T AND JOIN N3 FREEWAY WESTBOUND TOWARDS WESTVI	N RIGHT I ETURN AI GHT INTO LLE. TUR STVILLE	IN LEFT INTO SPINE ROAD OFF RAMP, PROCEED ALONG SPINE PRISON.RETURN ROUTE:FROM WESTVILLE PRISON DRIVE	
12.7	RIGHT AND PRO ROYAL SET DOV RAMP ONWARD JUCTION,TURN ROUTE DRIVE A	ICEED ALONG HAYFIELDS ROAD WHICH LEADS TO THE RE WN AND PICK UP UP PASSENGERS AND DRIVE BACK ALON: S M25 AND DRIVE ALONG SAME ROUTE AT N2 FREEWAY B LEFT AND JOIN N3 FREEWAY EASTWARDS,PASS TOLLGATI	SIDENTIA G HAYFIE RIDGE TA E AND TU	IUSA ROAD AND THEN RIGHT INTO MALANDELA ROAD AND THEN AL AREA TO PICK UP POINTS IN MOUNT ROYAL AND AT MOUNT ELDS ROAD AND TURN LEFT TO MALANDELA ROAD AND JOIN ON AKE RIGHT TURN AND JOIN N2 SOUTH. AT EB CLOETE JRN LEFT INTO RANK NO 253 ALONG WARWICK AVENUE RESERVE I: IN ROUTE NO.4 ABOVE THERE ARE PICK UP POINTS AND DROP	

		transport Department: Transport Province of KwaZulu-Natal		GAZETTE LGKZNG35-2023-NOV REGION: ALL
1)	Application Nun	nber: APP0166779	2)	Gazette Number: LGKZNG35-2023-NOV
3)	Applicant: SB N ID NO. 83092453 Association: INA		4)	Applicant Address: HOUSE NUMBER 0089 AFRICA AREA INANDA 4309
5)	Existing Licence ID NO. 72051352	9 Holder: WT NDWANDWE 992082	6)	Existing Licence Holder Address: 5 UJOJO ROAD KLOOF DURBAN KWA-ZULU NATAL 3610
7)	Type of applicat	ion: NORMAL TRANSFER	8)	Operating Licence Number: LGKZN1403000360
9)	Vehicle Type: M	INIBUS	10)	1 X 15 (SEATED) + 0 (STANDING)
11)	Region: GREAT	ER NORTH		
12.1		0054647 - EMTSHEBHENI TO KWA-MASHU CROSSRC BENI TAXI, RIGHT ALONG M25, RIGHT MALANDELA F		CROSSROADS TAXI RANK.
12.2	FROM: EMTSHE	0054662 - EMTSHEBHENI TO KWA-MASHU MENS HO: BENI TAXI RANK TO KWAMASHU MENS HOSTEL RIG HE END POINT AT THE INTERSECTION OF JABULA R	HT TO MALANDE	ELA ROAD, LEFT INTO MUSA ROAD, LEFT INTO JABULA ROAD AND DZO ROAD.
12.3	EMTSHEBHENI T RIGHT MALANDI LEFT R102, TUR AROUND AT THE RANK AND RETU ROAD, RIGHT IN	ELA ROAD, INTO HANSLET ROAD, RIGHT ABERDARE N RIGHT PHOENIX HIGHWAY, LEFT R102, RIGHT INA E RANK AND PROCEED ON IRELAND STREET, RIGHT JRN BACK ON THE SAME ROUTE TO VERULAM TAXI	ongaat taxi r, Drive, right f NDA Road, lef Inanda, right Rank proceed Phoenix highw	ANK PROCEED ALONG NTOKOZO ROAD, RIGHT MUSA ROAD, HOENIX HIGHWAY, PASS MAHATMA GHANDI MEMORIAL HOSPITAL T IRELAND STREET, DROP OFF AT VERULAM TAXI RANK, TURN R102, LEFT INTO MARKET LANE AND PROCEED TO TONGAAT TAXI ALONG NTOKOZO ROAD, RIGHT MUSA ROAD, RIGHT MALANDELA YAY, LEFT INTO R102, RIGHT INANDA ROAD, LEFT TURN IRELAND
12.4	FROM EMTSHEE ROUTE. FROM E		DALMEY MAIN F	USE ROAD UNTIL EMEPHINI DAM AND RETURN BACK ON THE SAME INTERSECTION P138 AND MOLWENI ROAD AT GWALA'S HOUSE

		transport Department: Transport Province of KwaZulu-Natal		GAZETTE LGKZNG35-2023-NOV REGION: ALL
1)	Application Num	ber: APP0166793	2)	Gazette Number: LGKZNG35-2023-NOV
3)	Applicant: TA KH ID NO. 620609045 Association: CLE		4)	Applicant Address: 62 CORNFIELD CRESCENT NEWLANDS WEST 4037
5)	Existing Licence ID NO. NOT APPL	Holder: NOT APPLICABLE ICABLE	6)	Existing Licence Holder Address: NOT APPLICABLE
7) 9)	Type of application	on: NEW OPERATING LICENCE	8) 10)	Operating Licence Number: LGKZN1503001739 1 X 15 (SEATED) + 0 (STANDING)
11)	Region: DURBAN		,	
12.1		048113 - KWADABEKA KK HOSTEL TO PINETOWN		
	RIGHT INTO CRO STREET INTO HIL LAUTH STREET T	MPTON STREET TURN RIGHT INTO UNION LANE TURN LE L STREET TAXI RANK AND RETURN WITH HILL STREET T	EFT INTO URN LEF HEPSTON	NIN DINKELMAN ROAD TURN RIGHT INTO SHEPSTONE ROAD TURN GLENUGIE ROAD JOIN MOODIE STREET TURN LEFT INTO HILL I INTO MOODIE STREET JOIN GLENUGIE ROAD TURN RIGHT INTO E ROAD TURN RIGHT INTO DUNKELMAN ROAD TURN RIGHT INTO RANK.
12.2	2206PC2206R400	048114 - KWADABEKA KK TO WESTMEAD		
	TURN LEFT INTO RICHMOND ROAD AND RETURN ALC TURN RIGHT INTI INTO LAUGHT ST JOIN HILLCLIMB F WESTMEAD / BAF SHEPSTONE ROA OLD MAIN ROAD	CROMPTON STREET TURN RIGHT INTO LAUTH STREET) TURN RIGHT INTO TRAFFORD STREET JOIN GOODWOC DNG THE SAME ROUTE TO KK TAXI RANK. (11) KK TO WE) 12TH STREET JOIN DINKELMAN ROAD TURN RIGHT INT REET TURN LEFT INTO GLENUGIE ROAD TURN RIGHT IN YOAD TO MONZA ROAD TO A DESIGNATED TAXI STOP AM (ERYFROM KK TAXI RANK TURN LEFT INTO NORTH ROAD D TURN RIGHT INTO CROMPTON STREET TURN RIGHT I RICHMOND ROAD TURN RIGHT INTO ALEXANDE ROAD.	TURN LEF DD ROAD STMEAD O SHEPS TO OLD M ND RETUF D, TURN F NTO LAUG	ET, JOIN DINKELMAN ROAD TURN RIGHT INTO SHEPSTONE ROAD T INTO GLENUGIE ROAD TURN RIGHT INTO OLD MAIN ROAD, TURN LEFT INTO MAHOGANY ROAD TO A DESIGNATED TAXI STOP METROFILE FROM KK TAXI RANK TURN LEFT INTO NORTH ROAD TONE ROAD TURN RIGHT INTO CROMPTON STREET TURN RIGHT AIN ROAD RICHMOND ROAD TURN RIGHT INTO TRAFFORD STREET IN ALONG THE SAME ROUTE TO KK TAXI RANK. (111) KK TO IGHT INTO 3RD AVENUE JOIN DINKELMAN ROAD TURN RIGHT INTO SHT ROAD, TURN LEFT INTO GLENUGIE ROAD, TURN RIGHT INTO T INTO MALCOM ROAD TURN RIGHT INTO CIRCUIT ROAD TURN I NTO MALCOM ROAD TURN RIGHT INTO CIRCUIT ROAD TURN I AXI STOP AND RETURN ALONG THE SAME ROUTE TO KK TAXI
12.3	21004R2206RK00	048118 - CLERMONT TO DURBAN		
	ROAD, TURN RIG ALIWAL STREET, UNIVERSITY AVE	HT INTO M13 JOIN N3, WESTERN FREE WAY, TURN RIGH TURN LEFT INTO PINE STREET, TURN RIGHT INTO RUSS	T INTO GE ELL STRE AND RET	ROAD, TURN LEFT INTO OTTO VOLEK ROAD JOIN STAPLETON REY STREET, TURN LEFT INTO WEST STREET, TURN LEFT INTO IET, TURN LEFT INTO LEOPOLD STREET, JOIN MARKET STREET, URN WITH WARWICK AVENUE, TURN LEFT INTO CANNONGATE
12.4	2206PC2206RK00	048107 - KWADABEKA TO PINETOWN		
	TURN RIGHT INT JOINING MOODIE STREET JOIN ST) SHEPSTONE ROAD, TURN RIGHT INTO CROMPTON STF STREET, TURN LEFT INTO HILL STREET, INTO HILL STRE	REET, TUF EET TAXI REET, TU	DAD, TURN LEFT INTO 3RD AVENUE, JOINING DINKELMAN ROAD, NI RIGHT INTO UNION LANE, TURN LEFT INTO GLENUGIE ROAD RANK AND RETURN WITH HILL STREET, TURN LEFT INTO MOODIE IRN LEFT INTO CROMPTON STREET, TURN LEFT INTO SHEPSTONE ROCEED TO KWA-DABEKA "A" TAXI RANK.
12.5	2206PC21004R00	048108 - KWADABEKA TO DURBAN		
	JOINING OTTO VO TURN LEFT INTO INTO LEOPOLD S	DLEK ROAD, JOIN STAPLETON ROAD, JOIN M13, JOIN N3 WEST STREET, TURN LEFT INTO ALIWAL STREET, TURN TREET, TO CITY MARKET, UNIVERSITY AVENUE TURN RI EFT INTO CANNONGATE ROAD ALONG N3 OFF RAMP AND	TURN RIG LEFT INT GHT INTC	DAD, TURN RIGHT INTO 3RD AVENUE JOIN DINKELMAN ROAD, HT INTO WESTERN FREEWAY, TURN RIGHT INTO GREY STREET O PINE STREET, TURN RIGHT INTO RUSSEL STREET, TURN LEFT RANK NO. 231 WARWICK AVENUE AND RETURN WITH WARWICK HE SAME ROUTE IN THE OPPOSITE DIRECTION AND PROCEED TO
12.6	2206PC2206RK00	048110 - KWADABEKA TO PINETOWN		
	ROAD, TURN RIG JOIN MOODIE STI JOIN GLENUGIE F INTO DINKELMAN	HT INTO SHEPSTONE ROAD, TURN RIGHT CROMPTON S' REET, TURN RIGHT INTO HILL STREET, INTO HILL TAXI R ROAD, TURN RIGHT INTO LAUTH STREET, TURN LEFT INT ROAD, TURN LEFT INTO 1ST AVENUE LEFT INTO NORTH	TREET, TU ANK AND O CROMF	O NORTH ROAD, TURN RIGHT INTO 3RD AVENUE JOIN DINKELMAN JRN RIGHT INTO UNION LANE, TURN LEFT INTO GLENUGIE ROAD RETURN WITH HILL STREET, TURN LEFT INTO MOODIE STREET JTON STREET, TURN LEFT INTO SHEPTONE ROAD, TURN RIGHT ND PROCEED TO KWA-DABEKA "D" TAXI RANK.
12.7	2206PC21004R00	048111 - KWADABEKA D TO DURBAN		
	ROAD, JOIN OTTO INTO WEST STRE STREET TURN RI) VOLEK ROAD JOIN STAPLETON ROAD, TURN LEFT TO N IET TURN LEFT INTO ALIWAL STREET TURN LEFT INTO P GHT INTO CITY MARKET UNIVERSITY AVENUE TURN RIG IET INTO CANNONGATE ROAD ALONG N3 OFF RAMP ANU	/13 JOIN ' INE STRE HT INTO F	D NORTH ROAD TURN RIGHT INTO 3RD AVENUE JOIN DINKELMAN WESTERN FREE WAY, TURN RIGHT INTO GREY STREET TURN LEFT ET, TURN RIGHT INTO RUSSEL STREET TURN LEFT INTO LEOPOLD RANK NO.231 WARWICK AVENUE AND RETURN WITH WARWICK HE SAME ROUTE IN THE OPPOSITE DIRECTION AND PROCEED TO
12.8	2206PC21004R00	048112 - KWADABEKA KK HOSTEL TO DURBAN		
	ROAD TURN RIGH TURN LEFT INTO MARKET, UNIVER	IT INTO M13 JOIN N3 TURN RIGHT INTO WESTERN FREEN ALIWAY STREET TURN LEFT INTO PINE STREET, TURN R	WAY, TUR RIGHT INT K AVENUI	ET JOIN DINKELMAN ROAD OTTO VOLEK ROAD JOIN STAPLETON N RIGHT INTO GREY STREET TURN LEFT INTO WEST STREET O RUSSEL STREET, TURN LEFT INTO LOPOLD STREET, TO CITY E AND RETURN AND RETURN WITH WARWICK AVENUE TURNING TE PROCEEDING TO KK HOSTEL TAXI RANK.

		transport	GAZETTE
Q.		Department:	LGKZNG35-2023-NOV
		Transport	DECION: ALL
	SURFERING SURF	Province of KwaZulu-Natal	REGION: ALL
12.9	GENERAL CONT 1).PASSENGERS 2) ON THE INBO AVENUE TAXI R 3) ON THE TRIP 4) ENTRY OR RA MUST BE SUPPI 5) WITHOUT HAY ACT 2000, THE F 6) AT RANKS, W RANK, EXCESS 7)RANK PERMIT TOWNS AND CIT 8) THE ALLOCAT GOOD FAITH AM CONFLICT DUE ERROR.IN SUCH	UND TRIP TO DURBAN, NO PASSENGERS MAY ANK NO.231 TO MOLWENI WYEBANK, NO PASSENGERS MA NAKING ON PRIVATE PROPERTY IS NOT PERMI LIED TO THE BOARD. VING ENTERED INTO AN AGREEMENT WITH OT PICKING UP OR SETTING OF PASSENGERS ON HETHER ON-STREET OR OFF-STREET, ONLY T VEHICLES MUST HOLD ELSEWHERE. S OR LETTERS OF AUTHORITY MUST BE PROD TIES AND IN PARTICULAR INTER-PROVINCIAL D TION OF ANY ROUTE OR PORTION OF ROUTE IS ND THAT SUCH ROUTE WILL BE INVALID SHOUL TO IT HAVING BEEN APPROVED BASED ON INC I INSTANCE THE OPERATING LICENCE MUST B	ITED WITHOUT THE WRITTEN PERMISSION OF THE LANDLORD, A COPY OF WHICH HER OPERATORS ON A COMMON ROUTE, AS CONTEMPLATED BY SECTION 88(2) OF SUCH AGREEMENT MUST BE SUPPLIED TO THE BOARD. HE TAXIS THAT CAN BE ACCOMADATED IN THE DEMARCATED AREA MAY OCCUPY THE UCED IN RESPECT OF ALL RANKS IN MUNICIPAL AREAS, IN PARTICULAR MAJOR
12.10	2206LS2206RK0	0050252 - DURBAN TO PINETOWN	
			JOIN N3, TO JOIN M13 TO JOIN UNDERWOOD ROAD TURN INTO CAVERSHAME TURN ID INTO HILL STREET TAXI RANK AND RETURN ALONG THE SAME ROUTE IN REVERSE
12.11	FROM UNIVERS	E ROAD ALONG SPINE ROAD, RIGHT INTO SPIN IE ROAD, TURN TO N3, JOIN WESTERN FREE W	IE, LEFT INTO CANNONGATE ROAD, INTO WESTERN FREEWAY (N3) LEFT INTO OFF- ROAD EXT. LEADING TO THE WESTVILLE PRISON. FROM WESTVILLE PRISON TURN AY, TURN RIGHT TO MARKET STREET, UNIVERSITY AVENUE TURN RIGHT TO RANK
12.12	FROM CLERMO	0048119 - CLERMONT TO PINETOWN NT TAXI RANK TURN RIGHT INTO CLERMONT R RIGHT INTO UNION LANE, TURN LEFT INTO GLE	OAD JOIN POSSELT ROAD JOIN SHEPSTONE ROAD, TURN RIGHT INTO CROMPTON INUGIE ROAD JOIN MOODIE STREET, TURN RIGHT INTO HILL STREET INTO HILL STREET
			ENUGIE ROAD, TURN RIGHT INTO LAUTH STREET, TURN LEFT INTO CROMPTON OAD JOIN CLERMONT ROAD TURN RIGHT INTO NORTH ROAD TO CLERMONT TAXI
12.13	FROM CLERMOI TURN RIGHT IN TRAFFORD ROA ROUTE TO CLEF FROM CLERMOI STREET, TURN I RIGHT INTO TR SAME ROUTE. FROM CLERMOI TURN RIGHT IN	TO LAUGHT STREET, TURN LEFT INTO GLENUG AD JOIN GOODWOOD ROAD, TURN LEFT INTO N RMONT TAXI RANK. NT TAXI RANK TURN RIGHT INTO CLERMONT R RIGHT INTO LAUTH STREET, TURN LEFT INTO G AFFORD ROAD JOIN HILLCLIMB ROAD TO MON2 NT TAXI RANK TURN RIGHT INTO CLERMONT R TO LAUTH STREET, TURN LEFT INTO GLENUGIB	IN POSSELT ROAD JOIN SHEPSTONE ROAD, TURN RIGHT INTO CROMPTON STREET, IE ROAD, TURN LEFT INTO OLD MAIN ROAD, JOIN RICHMOND ROAD, TURN RIGHT INTO IAHOGANY ROAD A TO A DESIGNATED TAXI STOP AND RETURN ALONG THE SAME DAD JOIN POSSELT ROAD JOIN SHEPSTONE ROAD, TURN RIGHT INTO CROMPTON SLENUGIE ROAD, TURN RIGHT INTO OLD MAIN ROAD JOIN RICHMOND ROAD, TURN YA TO A DESIGNATED TAXI STOP AND RETURN TO CLERMONT TAXI RANK ALONG THE DAD JOIN POSSELT ROAD SHEPSTONE ROAD, TURN RIGHT INTO CROMPTON STREET, HOAD JOIN POSSELT ROAD SHEPSTONE ROAD, TURN RIGHT INTO CROMPTON STREET, ROAD TURN RIGHT INTO OLD MAIN ROAD JOIN RICHMOND ROAD, TURN STREET, HIT INTO CICUIT ROAD, TURN AND RETURN TO CLARK ROAD, TURN RIGHT INTO ALEXANDER

2		transport Department:		GAZETTE LGKZNG35-2023-NOV
2		Transport Province of KwaZulu-Natal		REGION: ALL
1)	Application Nur	nber: APP0166715	2)	Gazette Number: LGKZNG35-2023-NOV
3)	Applicant: SM D ID NO. 68030363	DLAMINI	4)	Applicant Address: 1160 ZAZI RD CLERMOUNT
5)	Existing Licence ID NO. NOT APP	e Holder: NOT APPLICABLE LICABLE	6)	3610 Existing Licence Holder Address: NOT APPLICABLE
7)	Type of applicat	tion: NEW OPERATING LICENCE	8)	Operating Licence Number: LGKZN1503001840
))	Vehicle Type: M	INIBUS	10)	1 X 15 (SEATED) + 0 (STANDING)
1)	Region: DURBA	N WEST		
2.1	2206PC2206RK0	0048113 - KWADABEKA KK HOSTEL TO PINETOW	'N	
	RIGHT INTO CRO STREET INTO H LAUTH STREET	OMPTON STREET TURN RIGHT INTO UNION LANE ILL STREET TAXI RANK AND RETURN WITH HILL S	E TURN LEFT INTO (STREET TURN LEFT T INTO SHEPSTON	IN DINKELMAN ROAD TURN RIGHT INTO SHEPSTONE ROAD TURN SLENUGIE ROAD JOIN MOODIE STREET TURN LEFT INTO HILL 'INTO MOODIE STREET JOIN GLENUGIE ROAD TURN RIGHT INTO E ROAD TURN RIGHT INTO DUNKELMAN ROAD TURN RIGHT INTO RANK.
2.2	2206PC2206R40	0048114 - KWADABEKA KK TO WESTMEAD		
	TURN LEFT INTO RICHMOND ROA AND RETURN AI TURN RIGHT INT INTO LAUGHT S JOIN HILLCLIMB WESTMEAD / BA SHEPSTONE RO OLD MAIN ROAL	D CROMPTON STREET TURN RIGHT INTO LAUTH ND TURN RIGHT INTO TRAFFORD STREET JOIN G LONG THE SAME ROUTE TO KK TAXI RANK. (11) H TO 12TH STREET JOIN DINKELMAN ROAD TURN H TREET TURN LEFT INTO GLENUGIE ROAD TURN ROAD TO MONZA ROAD TO A DESIGNATED TAX KKERYFROM KK TAXI RANK TURN LEFT INTO NOF DAD TURN RIGHT INTO CROMPTON STREET TURI D RICHMOND ROAD TURN RIGHT INTO ALEXANDE	STREET TURN LEF OODWOOD ROAD 1 (K TO WESTMEAD / RIGHT INTO SHEPS' RIGHT INTO OLD M I STOP AND RETUR RTH ROAD, TURN R N RIGHT INTO LAUC E ROAD, TURN LEFT	ET, JOIN DINKELMAN ROAD TURN RIGHT INTO SHEPSTONE ROAD T INTO GLENUGIE ROAD TURN RIGHT INTO OLD MAIN ROAD, 'URN LEFT INTO MAHOGANY ROAD TO A DESIGNATED TAXI STOP METROFILE FROM KK TAXI RANK TURN LEFT INTO NORTH ROAD TONE ROAD TURN RIGHT INTO CROMPTON STREET TURN RIGHT AIN ROAD RICHMOND ROAD TURN RIGHT INTO TRAFFORD STREET N ALONG THE SAME ROUTE TO KK TAXI RANK. (111) KK TO IGHT INTO 3RD AVENUE JOIN DINKELMAN ROAD TURN RIGHT INTO 'INTO MALCOM ROAD TURN RIGHT MTO CIRCUIT ROAD TURN 'INTO MALCOM ROAD TURN RIGHT INTO CIRCUIT ROAD TURN 'AXI STOP AND RETURN ALONG THE SAME ROUTE TO KK TAXI
2.3		0048116 - CLERMONT TO PINETOWN		
	STREET, TURN RANK AND RETU INTO CROMPTO	RIGHT INTO UNION LANE, TURN LEFT INTO GLEN JRN WITH HILL STREET TURN LEFT INTO MOODII	IUGIE ROAD JOIN M E STREET JOIN GLE	ROAD JOIN SHEPSTONE ROAD, TURN RIGHT INTO CROMPTON OODIE, TURN RIGHT INTO HILL STREET INTO HILL STREET TAXI ENUGIE ROAD TURN RIGHT INTO LAUGHT STREET, TURN LEFT IAD CLERMONT ROAD JOIN CLERMONT ROAD TURN RIGHT INTO
2.4		0048117 - CLERMONT TO WESTMEAD		
	TURN RIGHT IN TRAFFORD ROA ROUTE TO CLEF CLERMONT ROA LEFT INTO GLEF MONZA ROAD T WESTMEAD/BAF TURN RIGHT IN JOIN RICHMONE	TO LAUGHT STREET TURN LEFT INTO GLENUGIE D JOIN GOODWOOD ROAD, TURN LEFT INTO MA MONT TAXI RANK. (II)CLERMONT TO WESTMEA AD JOIN POSSELT ROAD JOIN SHEPSTONE ROAD VUGIE ROAD TURN RIGHT INTO OLD MAIN ROAD O A DESIGNATED TAXI STOP AND RETURN TO CI KERY AND RETURN FROM CLERMONT TAXI RANK TO CROMPTON STREET TURN RIGHT INTO LAUG ROAD TURN RIGHT INTO ALEXANDER ROAD TU	ROAD, TURN LEFT HOGANY ROAD A T D/ METROFILE AND D TURN RIGHT INTO JOIN RICHMOND R LERMONT TAXI RAN (TURN RIGHT INTO HT STREET TURN L IRN LEFT TO MALC	ROAD SHEPSTONE ROAD, TURN RIGHT INTO CROMPTON STREET INTO OLD MAIN ROAD, JOIN RICHMOND ROAD, TURN RIGHT INTO O A DESIGNATED TAXI STOP AND RETURN ALONG THE SAME RETURN FROM CLERMONT TAXI RANK TURN RIGHT INTO CROMPTON STREET TURN RIGHT INTO LAUGHT STREET TURN DAD TURN RIGHT INTO TRAFFORD ROAD JOIN HILLCLIMB ROAD TO IK ALONG THE SAME ROUTE. (III) CLERMONT TO CLERMONT ROAD JOIN POSSELT ROAD JOIN SHEPSTONE ROAD EFT INTO GLENUGIE ROAD TURN RIGHT INTO OLD MAIN ROAD DUM ROAD TURN RIGHT INTO CIRCUIT ROAD TURN RIGHT INTO LOR ROAD TURN RIGHT INTO CIRCUIT ROAD TURN RIGHT INTO DUM ROAD TURN RIGHT SAME ROUTE TO CLERMONT TAXI RANK.
2.5	21004R2206RK0	0048118 - CLERMONT TO DURBAN		
	ROAD, TURN RI ALIWAL STREET UNIVERSITY AV	GHT INTO M13 JOIN N3, WESTERN FREE WAY, TU , TURN LEFT INTO PINE STREET, TURN RIGHT IN	JRN RIGHT INTO GF ITO RUSSELL STRE AVENUE AND RET	ROAD, TURN LEFT INTO OTTO VOLEK ROAD JOIN STAPLETON EY STREET, TURN LEFT INTO WEST STREET, TURN LEFT INTO ET, TURN LEFT INTO LEOPOLD STREET, JOIN MARKET STREET, URN WITH WARWICK AVENUE, TURN LEFT INTO CANNONGATE
2.6		0048107 - KWADABEKA TO PINETOWN		
	TURN RIGHT IN JOINING MOODI STREET JOIN S	TO SHEPSTONE ROAD, TURN RIGHT INTO CROMI E STREET, TURN LEFT INTO HILL STREET, INTO I	PTON STREET, TUR HILL STREET TAXI F LAUTH STREET, TU	DAD, TURN LEFT INTO 3RD AVENUE, JOINING DINKELMAN ROAD, N RIGHT INTO UNION LANE, TURN LEFT INTO GLENUGIE ROAD XANK AND RETURN WITH HILL STREET, TURN LEFT INTO MOODIE RN LEFT INTO CROMPTON STREET, TURN LEFT INTO SHEPSTONE ROCEED TO KWA-DABEKA "A" TAXI RANK.
2.7	2206PC21004R0	0048108 - KWADABEKA TO DURBAN		
	JOINING OTTO TURN LEFT INTO INTO LEOPOLD	/OLEK ROAD, JOIN STAPLETON ROAD, JOIN M13,) WEST STREET, TURN LEFT INTO ALIWAL STREI STREET, TO CITY MARKET, UNIVERSITY AVENUE LEFT INTO CANNONGATE ROAD ALONG N3 OFF F	, JOIN N3 TURN RIG ET, TURN LEFT INTO TURN RIGHT INTO	DAD, TURN RIGHT INTO 3RD AVENUE JOIN DINKELMAN ROAD, HT INTO WESTERN FREEWAY, TURN RIGHT INTO GREY STREET D PINE STREET, TURN RIGHT INTO RUSSEL STREET, TURN LEFT RANK NO. 231 WARWICK AVENUE AND RETURN WITH WARWICK HE SAME ROUTE IN THE OPPOSITE DIRECTION AND PROCEED TO
2.8	2206PC2206RK0	0048110 - KWADABEKA TO PINETOWN		
	ROAD, TURN RI	GHT INTO SHEPSTONE ROAD, TURN RIGHT CROI	MPTON STREET, TU LL TAXI RANK AND I) NORTH ROAD, TURN RIGHT INTO 3RD AVENUE JOIN DINKELMAN IRN RIGHT INTO UNION LANE, TURN LEFT INTO GLENUGIE ROAD RETURN WITH HILL STREET, TURN LEFT INTO MOODIE STREET

	V @ 944			
		transport		GAZETTE
G.		Department:		LGKZNG35-2023-NOV
-		Transport Province of KwaZulu-Nat	al	REGION: ALL
12.9		0048111 - KWADABEKA D TO DURBAI	N ABEKA CLINIC TURN RIGHT INTO NORTH ROAD TUI	
	ROAD, JOIN OT INTO WEST STR STREET TURN F	O VOLEK ROAD JOIN STAPLETON R EET TURN LEFT INTO ALIWAL STREE RIGHT INTO CITY MARKET UNIVERSIT LEFT INTO CANNONGATE ROAD ALO	ADEIX CEINE OTAN INSTITUTION TO KORTINGAD TO OAD, TURN LEFT TO M13 JOIN WESTERN FREE WA ET TURN LEFT INTO PINE STREET, TURN RIGHT IN TY AVENUE TURN RIGHT INTO RANK NO.231 WARW NG N3 OFF RAMP AND USING THE SAME ROUTE IN	AY, TURN RIGHT INTO GREY STREET TURN LEFT TO RUSSEL STREET TURN LEFT INTO LEOPOLD VICK AVENUE AND RETURN WITH WARWICK
12.10	2206PC21004R0	0048112 - KWADABEKA KK HOSTEL T	O DURBAN	
	ROAD TURN RIG TURN LEFT INT MARKET, UNIVE	GHT INTO M13 JOIN N3 TURN RIGHT I D ALIWAY STREET TURN LEFT INTO F RSITY AVENUE TURN RIGHT INTO R) TURN RIGHT INTO 12TH STREET JOIN DINKELMAN NTO WESTERN FREEWAY, TURN RIGHT INTO GRE PINE STREET, TURN RIGHT INTO RUSSEL STREET, ANK NO.231/ WARWICK AVENUE AND RETURN AND IP AND USING THE SAME ROUTE PROCEEDING TO	Y STREET TURN LEFT INTO WEST STREET , TURN LEFT INTO LEOPOLD STREET, TO CITY D RETURN WITH WARWICK AVENUE TURNING
12.11	2206PB21004R0	0048115 - CLERMONT TO DURBAN		
	M13 JOIN N3, W INTO PINE STRE RANK NO. 231 W	ESTERN FREE WAY TURN RIGHT INT EET, TURN RIGHT INTO RUSSEL STRE	ERMONT ROAD TURN LEFT INTO OTTO VOLEK ROA O GREY STREET TURN LEFT INTO WEST STREET EET, TURN LEFT INTO LEOPOLD, JOIN MARKET STI H WARWICK AVENUE TURN LEFT INTO CANNONGA	TURN LEFT INTO ALIWAL STREET TURN LEFT REET, UNIVERSITY AVENUE TURN RIGHT INTO
12.12	GENERAL CONE	0048121 - CONDITIONS DITIONS APPLICABLE TO ALL ROUTE:		
	2) ON THE INBO	UND TRIP TO DURBAN, NO PASSENG	OWN ONLY AT DESIGNATED TAXI RANKS OR TAXI S BERS MAY BE PICKED UPEN ROUTE FROM ENTERI	
		TO MOLWENI WYEBANK, NO PASSE	NGERS MAY BE SET DOWN UNTIL REACHING M13.	
	MUST BE SUPPI	IED TO THE BOARD.	IOT PERMITTED WITHOUT THE WRITTEN PERMISS	
	ACT 2000, THE F	PICKING UP OR SETTING OF PASSEN	IGERS ON SUCH AGREEMENT MUST BE SUPPLIED T, ONLY THE TAXIS THAT CAN BE ACCOMADATED	TO THE BOARD.
	RANK. EXCESS	VEHICLES MUST HOLD ELSEWHERE	T BE PRODUCED IN RESPECT OF ALL RANKS IN MU	
	TOWNS AND CIT	TIES AND IN PARTICULAR INTER-PRO		
	GOOD FAITH AN	ID THAT SUCH ROUTE WILL BE INVAI	LID SHOULD IT TRANSPIRE THAT THE ROUTE OR F ED ON INCORRECT OR FALSE INFORMATION SUP!	PORTION THERE OF WILL, OR HAS CAUSED
	ERROR.IN SUCH	I INSTANCE THE OPERATING LICENC	EE MUST BE RETURNED TO THE BOARD FOR COR IICLE INSURANCE AS WELL AS PERSONAL LIABILIT	RECTION.
12.13		0050241 - KWADABEKA D TO DURBA		
	ROAD, JOIN OT LEFT INTO WES LEOPOLD STRE	TO VOLEK ROAD, JOIN STAPLETON R T STREET, TURN LEFT INTO ALIWAL ET, TURN RIGHT INTO CITY MARKET	SEKA CLINIC TURN RIGHT INTO NORTH ROAD, TUR ROAD, TURN LEFT TO M13, JOIN N3, WESTERN FRE STREET, TURN LEFT INTO PINE STREET, TURN RIG , UNIVERSITY AVENUE, TURN RIGHT INTO RANK N ROAD ALONG N3 OFF RAMP AND USING THE SAM	E WAY, TURN RIGHT INTO GREY STREET, TURN GHT INTO RUSSEL STREET, TURN LEFT INTO O. 231 WARWICK AVENUE AND RETURN WITH
	PROCEED TO K	WADABEKA D TAXI RANK.		
12.14		0050243 - KK HOSTEL TO DURBAN		
	STAPLETON RO STREET, TURN TO CITY MARKE	AD, TURN RIGHT INTO M13 JOIN N3, LEFT INTO AILWAL STREET, TURN LE T, UNIVERSITY AVENUE, TURN RIGH), TURN RIGHT INTO 12TH STREET JOIN DINKELMA TURN RIGHT INTO WESTERN FREEWAY, TURN RIG FT INTO PINE STREET, TURN RIGHT INTO RUSSEL IT INTO RANK NO. 231/ WARWICK AVENUE AND RE D USING THE SAME ROUTE PROCEEDING TO KK H	GHT INTO GREY STREET, TURN LEFT INTO WEST L STREET, TURN LEFT INTO LEOPOLD STREET, TURN WITH WARWICK AVENUE TURNING LEFT
12.15	2206PC2206RK0	0050246 - KK HOSTEL TO PINETOWN	I	
	TURN RIGHT IN HILL STREET IN INTO LAUTH STI INTO 1ST AVEN	TO CROMPTON STREET, TURN RIGH TO HILL STREET TAXI RANK AND RE REET, TURN LEFT INTO CROMPTON JE, TURN LEFT INTO NORTH ROAD,	RN RIGHT INTO 12TH STREET, JOIN DINKELMAN RC T INTO UNION LANE, TURN LEFT INTO GLENUGIE F TURN WITH HILL STREET, TURN LEFT INTO MOODI STREET, TURN LEFT INTO SHEPSTONE ROAD, TUF TURN RIGHT INTO AND INTO KK TAXI RANK.	ROAD, JOIN MOODIE STREET, TURN LEFT INTO IE STREET, JOIN GLENUGIE ROAD, TURN RIGHT
12.16	2206PC21004R0	0048109 - KWADABEKA A TO DURBAI	N	
	JOINING OTTO V TURN LEFT INTO INTO LEOPOLD	/OLEK ROAD, JOIN STAPLETON ROA D WEST STREET, TURN LEFT INTO AI STREET, TO CITY MARKET, UNIVERS LEFT INTO CANNONGATE ROAD ALO	TEL TURN LEFT INTO NORTH ROAD, TURN RIGHT II D, JOIN M13, JOIN N3 TURN RIGHT INTO WESTERN IWAL STREET, TURN LEFT INTO PINE STREET. TU ITY AVENUE TURN RIGHT INTO RANK NO. 231 WAR NG N3 OFF RAMP AND USING THE SAME ROUTE IN	I FREEWAY, TURN RIGHT INTO GREY STREET IRN RIGHT INTO RUSSEL STREET, TURN LEFT RWICK AVENUE AND RETURN WITH WARWICK
12.17		0048119 - CLERMONT TO PINETOWN		
	STREET, TURN TAXI RANK.		ERMONT ROAD JOIN POSSELT ROAD JOIN SHEPST T INTO GLENUGIE ROAD JOIN MOODIE STREET, TU	
	RETURN			
			ET JOIN GLENUGIE ROAD, TURN RIGHT INTO LAUT POSSELT ROAD JOIN CLERMONT ROAD TURN RIGH	

		transport Department: Transport Province of KwaZulu-Natal	GAZETTE LGKZNG35-2023-NOV REGION: ALL
12.18	21004R2206P900	0048120 - CLERMONT TO WESTMEAD	
	TURN RIGHT INT TRAFFORD ROA	NT TAXI RANK TURN INTO CLERMONT ROAD JOIN POSSELT ROAD JOIN SHEPST(TO LAUGHT STREET, TURN LEFT INTO GLENUGIE ROAD, TURN LEFT INTO OLD M LO JOIN GOODWOOD ROAD, TURN LEFT INTO MAHOGANY ROAD A TO A DESIGN/ RMONT TAXI RANK.	AIN ROAD, JOIN RICHMOND ROAD, TURN RIGHT INTO
	STREET, TURN F	NT TAXI RANK TURN RIGHT INTO CLERMONT ROAD JOIN POSSELT ROAD JOIN SI RIGHT INTO LAUTH STREET, TURN LEFT INTO GLENUGIE ROAD, TURN RIGHT INT AFFORD ROAD JOIN HILLCLIMB ROAD TO MONZA TO A DESIGNATED TAXI STOP A	O OLD MAIN ROAD JOIN RICHMOND ROAD, TURN
	TURN RIGHT INT ALEXANDER RO	NT TAXI RANK TURN RIGHT INTO CLERMONT ROAD JOIN POSSELT ROAD SHEPS TO LAUTH STREET, TURN LEFT INTO GLENUGIE ROAD TURN RIGHT INTO OLD MA IAD, TURN LEFT TO MALCOLM ROAD, TURN RIGHT INTO CIRCUIT ROAD, TURN RI IGNATED TAXI STOP AND RETURN ALONG THE SAME ROUTE TO CLERMONT TAX	NIN ROAD JOIN RICHMOND ROAD, TURN RIGHT INTO GHT INTO CLARK ROAD, TURN LEFT INTO ALEXANDER
12.19	2206PC2206RK0	0050236 - KWADABEKA A TO PINETOWN	
	TURN RIGHT INT JOINING MOODI STREET JOIN GI	EKA A TAXI RANK, PASSING KK HOSTEL TURN LEFT INTO NORTH ROAD, TURN LE TO SHEPSTONE ROAD, TURN RIGHT INTO CROMPTON STREET, TURN RIGHT INT E STREET, TURN LEFT INTO HILL STREET, INTO HILL STREET TAXI RANK AND RE LENUGIE ROAD TURN RIGHT INTO LAUTH STREET, TURN LEFT INTO CROMPTON KELMAN ROAD TURN LEFT INTO NORTH ROAD, AND PROCEED TO KWA-DABEKA	O UNION LANE, TURN LEFT INTO GLENUGIE ROAD TURN WITH HILL STREET, TURN LEFT INTO MOODIE STREET, TURN LEFT INTO SHEPSTONE ROAD TURN
12.20	2206PC2206RK0	0050238 - KWADABEKA D TO PINETOWN	
	ROAD, TURN RIG ROAD JOIN MOO STREET JOIN GI	IEKA, D TAXI RANK, PASSING KWA- DABEKA CLINIC TURN RIGHT INTO NORTH RC GHT INTO SHEPSTONE ROAD, TURN RIGHT INTO CROMPTON STREET, TURN RIG DDIE STREET, TURN RIGHT INTO HILL STREET, INTO HILL TAXI RANK AND RETUR LENUGIE ROAD, TURN RIGHT INTO LAUTH STREET, TURN LEFT INTO CROMPTON KELMAN ROAD, TURN LEFT INTO 1ST AVENUE, LEFT INTO NORTH ROAD AND PR	HT INTO UNION LANE, TURN LEFT INTO GLENUGIE N WITH HILL STREET, TURN LEFT INTO MOODIE I STREET, TURN LEFT INTO SHEPSTONE ROAD, TURN
12.21	2206PC2206RK0	0050247 - KK HOSTEL TO WESTMEAD	
	TURN LEFT INTO RICHMOND ROA	RANK TURN LEFT INTO NORTH ROAD, TURN RIGHT INTO 12TH STREET, JOIN DINI O CROMPTON STREET, TURN RIGHT INTO LAUTH STREET, TURN LEFT INTO GLEI DI, TURN RIGHT INTO TRAFFORD STREET, JOIN GOODWOOD ROAD, TURN LEFT LONG THE SAME ROUTE TO KK TAXI RANK.	NUGIE ROAD, TURN RIGHT INTO OLD MAIN ROAD,
	ROAD, TURN RIG	RANK TURN LEFT INTO NORTH ROAD, TURN RIGHT INTO 12TH STREET JOIN DINK GHT INTO SHEPSTONE ROAD, TURN RIGHT INTO CROMPTON STREET, TURN RIG D, TURN RIGHT INTO OLD MAIN ROAD, RICHMOND ROAD, TURN RIGHT INTO TRA IGNATED TAXI STOP, AND RETURN ALONG THE SAME ROUTE TO KK TAXI RANK.	HT INTO LAUGHT STREET, TURN LEFT INTO FFORD STREET JOIN HILLCLIMB ROAD, TO MONZA
	ROAD, TURN RIG ROAD, TURN RIG INTO CIRCUIT R	RANK TURN LEFT INTO NORTH ROAD, TURN RIGHT INTO 3RD AVENUE JOIN DINK GHT INTO SHEPSTONE ROAD, TURN RIGHT INTO CROMPTON STREET, TURN RIG GHT INTO OLD MAIN ROAD, RICHMOND ROAD, TURN RIGHT INTO ALEXANDER RO OAD, TURN RIGHT INTO CLARK ROAD, TURN LEFT UNTO ALEXANDER ROAD TO / D KK TAXI RANK.	HT INTO LAUGHT ROAD, TURN LEFT INTO GLENUGIE DAD, TURN LEFT INTO MALCOM ROAD, TURN RIGHT

	transport Department: Transport Province of KwaZulu-Natal		GAZETTE LGKZNG35-2023-NOV REGION: ALL
1)	Application Number: APP0165372	2)	Gazette Number: LGKZNG35-2023-NOV
3)	Applicant: S NYEMBE ID NO. 9711125680085 Association: NAZARETH TAXI ASSOCIATION	4)	Applicant Address: 621 NKANYEZI ROAD EASTERN BUFFER NEW GERMANY PINETOWN 3610
5)	Existing Licence Holder: SB NYEMBE ID NO. 7008030637082	6)	Existing Licence Holder Address: 621 NKANIEZI RD NEW GERMANY PINETOWN 3610
7)	Type of application: DECEASED TRANSFER AND NEW OPERATING LICENCE	8)	Operating Licence Number: LGKZN1503000551
9)	Vehicle Type: MINIBUS TAXI	10)	1 X 9-16 (SEATED) + 0 (STANDING)
11)	Region: DURBAN WEST		
12.1	2206R72206RK00047680 - NAZARETH TO PINETOWN FROM NAZARETH, INTO WILSON DRIVE, LEFT INTO ACACIA ROAD, INTO MA INTO VOORTREKKER STREET, RIGHT INTO MARIANHILL ROAD, RIGHT INTO AVENUE, INTO PINETOWN RANK IN THE VICINITY OF MODDIE, HILL AND ANI 2.1 PINETOWN TO NAZARETH AND ISLAND VIA ASHLEY RETURN ROUTE 1 FROM PINETOWN TAXI RANK, INTO DALES AVENUE, RIGHT INTO CROMPTO LEFT INTO VOORTREKKER STREET, INTO PROMET SCHOOL AND RETURN A RIGHT INTO VOORTREKKER STREET, INTO PROMET SCHOOL AND RETURN A RIGHT INTO VOORTREKKER STREET, INTO PROMET SCHOOL AND RETURN A RIGHT INTO VOORTREKKER STREET, INTO PROMET SCHOOL AND RETURN A RICHMOND ROAD (M1), LEFT INTO SEVENTH AVENUE, RIGHT INTO ADAMS I RIGHT INTO RUDLOFF ROAD, AND PROCEED TO ISLAND. RETURN ROUTE 2 FROM PINETOWN TAXI RANK, INTO DALES AVENUE, RIGHT INTO CROMPTO INTO AZLEA ROAD, RIGHT INTO JAMES HERBERT ROAD, LEFT INTO MARIA LEFT INTO STREICHER PLACE, LEFT INTO PFANNER ROAD, RIGHT INTO SAL ROAD, INTO WILSON ROAD AND PROCEED TO NAZARETH. RETURN ROUTE 3 FROM PINETOWN TAXI RANK, INTO DALES AVENUE, RIGHT INTO CROMPTO RIGHT INTO MERSIFIELD ROAD, LEFT INTO JELICO STREET, RIGHT INTO SCHUPTO RIGHT INTO MERSIFIELD ROAD, LEFT INTO JELICO STREET, RIGHT INTO SLEU PARK, BACK ALONG BRENT ROAD, LEFT INTO BENHEIM ROAD, LEFT INTO JELIC 2206R72206B400047641 - NAZARETH TO WESTMEAD AND RETURN.	FORRE DERSOI N STRE ALONG ¹ ROAD, F N STRE N RIDG JTER DF N STRE ENHEIN O STRE	STER ROAD, LEFT INTO CROMPTON STREET, LEFT INTO DALES N ROAD. EET, RIGHT INTO FORREST ROAD, LEFT INTO MARIANHILL ROAD, VOORTREKKER STREET, LEFT INTO MARIANHILL ROAD, LEFT INTO RIGHT INTO MARIAN RIDGE DRIVE, LEFT INTO HOLZNER ROAD, EET, INTO CAVERSHAM, RIGHT INTO MARIAN RIDGE DRIVE, LEFT RIVE, RIGHT INTO HOLZNER ROAD, RIGHT INTO RUDLOFF ROAD, RIVE, RIGHT INTO JAMES HERBERT DRIVE, RIGHT INTO ACACIA EET, INTO CAVERSHAM, LEFT INTO WINSTON CHURCHILL DRIVE, M ROAD, INTO BRENT ROAD, VIA TRAFALGAR CIRCLE, MOSLEY ET, LEFT INTO MERRIFIELD ROAD, RIGHT INTO COLLINS ROAD,
12.2	2206R72206R400047681 - NAZARETH TO WESTMEAD AND RETURN: FROM NAZARETH INTO WILSON DRIVE, LEFT INTO ACACIA ROAD, INTO MAF AVENUE, RIGHT INTO RICHMOND ROAD (M1), LEFT INTO WESTMEAD ROAD ALEXANDER ROAD, LEFT INTO TAFFORD ROAD, LEFT INTO HILLCLIMB ROAI INTO LEEUKOP ROAD, RIGHT INTO GOODWOOD ROAD, INTO HILLCLIMB RO RICHMOND ROAD, LEFT INTO SEVENTH AVENUE, RIGHT INTO ADAMS ROAE WILSON DRIVE, AND PROCEED TO NAZARETH.	, RIGHT D, RIGH AD, INT	INTO CIRCUIT ROAD, RIGHT INTO LARK ROAD, LEFT INTO IT INTO MONZA ROAD, RIGHT INTO MONTE CARLO ROAD, RIGHT O TRAFFORD ROAD, LEFT INTO GILLITS ROAD, RIGHT INTO
12.3	2206R72206PA00047682 - NAZARETH TO NEW GERMANY VIA PINESIDE AND FROM NAZARETH INTO WILSON DRIVE, LEFT INTO FRARA DRIVE, LEFT INTO INTO CROMPTON STREET - RIGHT INTO OLD MAIN ROAD, LEFT INTO ESCON INTO SHEPSTONE ROAD, RIGHT INTO CROMPTON STREET ALTERNATIVE: LEFT INTO SHEPSTONE ROAD, RIGHT INTO REGENT STREET OLD MAIN ROAD, LEFT INTO CROMPTON STREET - INTO CAVERSHAM, LEFT RIGHT INTO WILSON DRIVE, INTO NAZARETH.	D LESTE M ROAD T, RIGH	ER ROAD, RIGHT INTO MARITZ ROAD, RIGHT INTO CAVERSHAM, , RIGHT INTO CHALSEA AVENUE, LEFT INTO REGENT STREET, LEFT T INTO CHALSEA AVENUE, LEFT INTO ESCOM ROAD, RIGHT INTO
12.4	2206R72206LS00047679 - NAZARETH TO DURBAN		
	FROM NAZARETH INTO WILSON DRIVE, RIGHT INTO IFAFA DRIVE, LEFT INTO M13, INTO THE N3, ALONG THE N3, LEFT INTO AN OFF-RAMP TO BEREA RO. PINE STREET, AND PROCEED TO THE TAXI RANK ALLOCATED BY THE MUNI RETURN ROUTE: FROM AN APPROVED TAXI RANK, ALONG THE N3, INTO THE M13, LEFT INTO CAVERSHAM, LEFT INTO WINSTON CHURCHILL DRIVE, RIGHT INTO FRARA I	AD NOR ICIPALI	RTH, ALONG SOLDIER'S WAY, RIGHT INTO PINE STREET, ALONG TY. F-RAMP TO M7, LEFT INTO UNDERWOOD ROAD, LEFT INTO
12.5	2206R72206R300047683 - NAZARETH - MARIANHILL (ST. MARY'S HOSPITAL)		
	FROM NAZARETH ALONG MKHIZE ROAD, INTO WILSON DRIVE, LEFT INTO A RIGHT INTO RUDLOFF ROAD, LEFT INTO HOLZNER ROAD, INTO MARIANHILL HOSPITAL. RETURN ROUTE: FROM ST' MARY'S HOSPITAL, ALONG ABBOT ROAD, INTO MARIANHILL ROAD SAUTER DRIVE, RIGHT INTO JAMES HERBERT ROAD, RIGHT INTO ACACIA R NAZARETH.	L ROAD D, RIGH	, INTO ABBOT FRANCIS ROAD, AND PROCEED TO ST. MARY'S

		transport Department: Transport Province of KwaZulu-Natal		GAZETTE LGKZNG35-2023-NOV REGION: ALL		
1)	Application Nur	nber: APP0166288	2)	Gazette Number: LGKZNG35-2023-NOV		
3)	Applicant: TA K ID NO. 95011253 Association: CL		4)	Applicant Address: 547 10TH AVENUE CLERMONT DURBAN 3610		
5)	Existing Licence ID NO. 80100554	e Holder: S HLONGWANE 153089	6)	Existing Licence Holder Address: NEWBURY DRIVE NEW GERMANY 3610		
7)	Type of applicat	ion: NORMAL TRANSFER	8)	Operating Licence Number: LGKZN1503002742		
9)	Vehicle Type: M	INIBUS	10)	1 X 15 (SEATED) + 0 (STANDING)		
11)	Region: DURBA	N WEST	,			
12.1	21004R2206RK0	0048118 - CLERMONT TO DURBAN				
	FROM CLERMONT TAXI RANK TURN RIGHT INTO CLERMONT ROAD, JOIN POSSELT ROAD, TURN LEFT INTO OTTO VOLEK ROAD JOIN STAPLETON ROAD, TURN RIGHT INTO M13 JOIN N3, WESTERN FREE WAY, TURN RIGHT INTO GREY STREET, TURN LEFT INTO WEST STREET, TURN LEFT INTO ALIWAL STREET, TURN LEFT INTO PINE STREET, TURN RIGHT INTO RUSSELL STREET, TURN LEFT INTO LEOPOLD STREET, JOIN MARKET STREET, UNIVERSITY AVENUE TURN RIGHT INTO RANK NO.231 WARWICK AVENUE AND RETURN WITH WARWICK AVENUE, TURN LEFT INTO CANNONGATE ROAD ONTO N3 OFF RAMP AND USE SAME ROUTE TO CLERMONT TAXI RANK.					
12.2	GENERAL CONU 1).PASSENGERS 2) ON THE INBO AVENUE TAXIR 3) ON THE TRIP 4) ENTRY OR R/ MUST BE SUPPI 5) WITHOUT HAY ACT 2000, THE F 6) AT RANKS, W RANK, EXCESS 7)RANK PERMIT TOWNS AND CI 8) THE ALLOCAT GOOD FAITH AM CONFLICT DUE ERROR.IN SUCH 9) THE VEHICLE 2206PC2206LS0 FROM KWADABI ROAD, JOIN OTT LEFT INTO WES	UND TRIP TO DURBAN, NO PASSENGERS MAY BE PICKE ANK NO.231 TO MOLWENI WYEBANK, NO PASSENGERS MAY BE SET INKING ON PRIVATE PROPERTY IS NOT PERMITTED WIT JED TO THE BOARD. /ING ENTERED INTO AN AGREEMENT WITH OTHER OPE /ICKING UP OR SETTING OF PASSENGERS ON SUCH AG HETHER ON-STREET OR OFF-STREET, ONLY THE TAXIS VEHICLES MUST HOLD ELSEWHERE. S OR LETTERS OF AUTHORITY MUST BE PRODUCED IN TIES AND IN PARTICULAR INTER-PROVINCIAL DESTINAT 'ION OF ANY ROUTE OR PORTION OF ROUTE IS SUBJEC ID THAT SUCH ROUTE WILL BE INVALID SHOULD IT TRA INSTANCE THE OPERATING LICENCE MUST BE RETURE MUST BE COVERED BY MOTOR VEHICLE INSURANCE A 20050241 - KWADABEKA D TO DURBAN EKA D TAXI RANK, PASSING KWADABEKA CLINIC TURN I TO TO TAXI RANK, PASSING KWADABEKA CLINIC TURN LEFT T S TREET, TURN LEFT INTO ALLWAL STREET. TURN LEFT T	ED UPEN RO T DOWN UNT THOUT THE ' RATORS ON REEMENT M THAT CAN I RESPECT C IONS. TT TO THE C NSPIRE THA OR FALSE I NED TO THE S WELL AS RIGHT INTO O M13, JOIN T INTO PINE	WRITTEN PERMISSION OF THE LANDLORD, A COPY OF WHICH I A COMMON ROUTE, AS CONTEMPLATED BY SECTION 88(2) OF INJST BE SUPPLIED TO THE BOARD. 3E ACCOMADATED IN THE DEMARCATED AREA MAY OCCUPY THE F ALL RANKS IN MUNICIPAL AREAS, IN PARTICULAR MAJOR ONDITION THAT IT HAS BEEN APPROVED AND ALLOCATED IN T THE ROUTE OR PORTION THERE OF WILL, OR HAS CAUSED INFORMATION SUPPLIED TO THE BOARD OR AS RESULT OF AN E BOARD FOR CORRECTION. PERSONAL LIABILITY INSURANCE.		
	WARWICK AVEN PROCEED TO K	IUE, TURN LEFT INTO CANNONGATE ROAD ALONG N3 C WADABEKA D TAXI RANK.		IGHT INTO RANK NO. 231 WARWICK AVENUE AND RETURN WITH ID USING THE SAME ROUTE IN THE OPPOSITE DIRECTION AND		
12.4	2206PC2206LS00050243 - KK HOSTEL TO DURBAN FROM KK TAXI RANK TURN LEFT INTO NORTH ROAD, TURN RIGHT INTO 12TH STREET JOIN DINKELMAN ROAD JOIN OTTO VOLEK ROAD, JOIN STAPLETON ROAD, TURN RIGHT INTO M13 JOIN N3, TURN RIGHT INTO WESTERN FREEWAY, TURN RIGHT INTO GREY STREET, TURN LEFT INTO LEOPOLD STREET, STREET, TURN LEFT INTO AILWAL STREET, TURN LEFT INTO PINE STREET, TURN RIGHT INTO RUSSEL STREET, TURN LEFT INTO LEOPOLD STREET, TO CITY MARKET, UNIVERSITY AVENUE, TURN RIGHT INTO RANK NO. 231/ WARWICK AVENUE AND RETURN WITH WARWICK AVENUE TURNING LEFT INTO CANNONGATE ROAD ALONG N3 OFF RAMP AND USING THE SAME ROUTE PROCEEDING TO KK HOSTEL TAXI RANK.					
12.5	2206PC2206RK00050246 - KK HOSTEL TO PINETOWN FROM KK RANK TURN LEFT INTO NORTH ROAD, TURN RIGHT INTO 12TH STREET, JOIN DINKELMAN ROAD, TURN RIGHT INTO SHEPSTONE ROAD, TURN RIGHT INTO CROMPTON STREET, TURN RIGHT INTO UNION LANE, TURN LEFT INTO GLENUGIE ROAD, JOIN MODDIE STREET, TURN LEFT INTO					
10.0	INTO LAUTH STI INTO 1ST AVEN	REET, TURN LEFT INTO CROMPTON STREET, TURN LEF JE, TURN LEFT INTO NORTH ROAD, TURN RIGHT INTO A	T INTO SHEP	LEFT INTO MOODIE STREET, JOIN GLENUGIE ROAD, TURN RIGHT STONE ROAD, TURN RIGHT INTO DINKELMAN ROAD, TURN RIGHT TAXI RANK.		
12.6	FROM KWADAB JOINING OTTO TURN LEFT INTO INTO LEOPOLD AVENUE TURN I KWA-DABEKA "/	/OLEK ROAD, JOIN STAPLETON ROAD, JOIN M13, JOIN N) WEST STREET, TURN LEFT INTO ALIWAL STREET, TUF STREET, TO CITY MARKET, UNIVERSITY AVENUE TURN LEFT INTO CANNONGATE ROAD ALONG N3 OFF RAMP A (" TAXI RANK.	13 TURN RIG RN LEFT INTO RIGHT INTO	DAD, TURN RIGHT INTO 3RD AVENUE JOIN DINKELMAN ROAD, HT INTO WESTERN FREEWAY, TURN RIGHT INTO GREY STREET D PINE STREET, TURN RIGHT INTO RUSSEL STREET, TURN LEFT RANK NO. 231 WARWICK AVENUE AND RETURN WITH WARWICK HE SAME ROUTE IN THE OPPOSITE DIRECTION AND PROCEED TO		
12.7	21004R2206RK0	0048119 - CLERMONT TO PINETOWN				
	STREET, TURN TAXI RANK.			ROAD JOIN SHEPSTONE ROAD, TURN RIGHT INTO CROMPTON OODIE STREET, TURN RIGHT INTO HILL STREET INTO HILL STREET		
	RETURN					
				N RIGHT INTO LAUTH STREET, TURN LEFT INTO CROMPTON T ROAD TURN RIGHT INTO NORTH ROAD TO CLERMONT TAXI		

S		transport Department:	GAZETTE
		Transport	
	ALSONALUNG SALM	Province of KwaZulu-Natal	REGION: ALL
12.8	21004R2206P900	0048120 - CLERMONT TO WESTMEAD	
	TURN RIGHT INT TRAFFORD ROA	TO LAUGHT STREET, TURN LEFT INTO GLENUGIE ROAD	SELT ROAD JOIN SHEPSTONE ROAD, TURN RIGHT INTO CROMPTON STREET,), TURN LEFT INTO OLD MAIN ROAD, JOIN RICHMOND ROAD, TURN RIGHT INTO NY ROAD A TO A DESIGNATED TAXI STOP AND RETURN ALONG THE SAME
	STREET, TURN I	RIGHT INTO LAUTH STREET, TURN LEFT INTO GLENUG	IN POSSELT ROAD JOIN SHEPSTONE ROAD, TURN RIGHT INTO CROMPTON IE ROAD, TURN RIGHT INTO OLD MAIN ROAD JOIN RICHMOND ROAD, TURN DESIGNATED TAXI STOP AND RETURN TO CLERMONT TAXI RANK ALONG THE
	TURN RIGHT INT ALEXANDER RO	TO LAUTH STREET, TURN LEFT INTO GLENUGIE ROAD	N POSSELT ROAD SHEPSTONE ROAD, TURN RIGHT INTO CROMPTON STREET, TURN RIGHT INTO OLD MAIN ROAD JOIN RICHMOND ROAD, TURN RIGHT INTO O CIRCUIT ROAD, TURN RIGHT INTO CLARK ROAD, TURN LEFT INTO ALEXANDER ROUTE TO CLERMONT TAXI RANK.
12.9	2206PC2206RK0	0050236 - KWADABEKA A TO PINETOWN	
	TURN RIGHT IN JOINING MOODI STREET JOIN GI	TO SHEPSTONE ROAD, TURN RIGHT INTO CROMPTON E STREET, TURN LEFT INTO HILL STREET, INTO HILL S	TO NORTH ROAD, TURN LEFT INTO 3RD AVENUE JOINING DINKELMAN ROAD, STREET, TURN RIGHT INTO UNION LANE, TURN LEFT INTO GLENUGIE ROAD TREET TAXI RANK AND RETURN WITH HILL STREET, TURN LEFT INTO MOODIE RN LEFT INTO CROMPTON STREET, TURN LEFT INTO SHEPSTONE ROAD TURN ROCEED TO KWA-DABEKA A TAXI RANK.
12.10	2206PC2206RK0	0050238 - KWADABEKA D TO PINETOWN	
	ROAD, TURN RIG ROAD JOIN MOO STREET JOIN GI	GHT INTO SHEPSTONE ROAD, TURN RIGHT INTO CROM DDIE STREET, TURN RIGHT INTO HILL STREET, INTO HI LENUGIE ROAD, TURN RIGHT INTO LAUTH STREET, TUI	RN RIGHT INTO NORTH ROAD, TURN RIGHT INTO 3RD AVENUE JOIN DINKELMAN IPTON STREET, TURN RIGHT INTO UNION LANE, TURN LEFT INTO GLENUGIE LL TAXI RANK AND RETURN WITH HILL STREET, TURN LEFT INTO MOODIE RN LEFT INTO CROMPTON STREET, TURN LEFT INTO SHEPSTONE ROAD, TURN ITO NORTH ROAD AND PROCEED TO KWA DABEKA "D" TAXI RANK.
12.11	2206PC2206RK0	0050247 - KK HOSTEL TO WESTMEAD	
	TURN LEFT INTO RICHMOND ROA	CROMPTON STREET, TURN RIGHT INTO LAUTH STRE	O 12TH STREET, JOIN DINKELMAN ROAD, TURN RIGHT INTO SHEPSTONE ROAD, ET, TURN LEFT INTO GLENUGIE ROAD, TURN RIGHT INTO OLD MAIN ROAD, WOOD ROAD, TURN LEFT INTO MAHOGANY ROAD TO A DESIGNATED TAXI STOP
	ROAD, TURN RIG		IPTON STREET, TURN RIGHT INTO LAUGHT STREET, TURN LEFT INTO
	ROAD, TURN RIG ROAD, TURN RIG INTO CIRCUIT R	GHT INTO OLD MAIN ROAD, RICHMOND ROAD, TURN RI	O 3RD AVENUE JOIN DINKELMAN IPTON STREET, TURN RIGHT INTO LAUGHT ROAD, TURN LEFT INTO GLENUGIE IGHT INTO ALEXANDER ROAD, TURN LEFT INTO MALCOM ROAD, TURN RIGHT O ALEXANDER ROAD TO A DESIGNATED TAXI STOP, AND RETURN ALONG THE

		transport		GAZETTE
- Sh		Department:		LGKZNG35-2023-NOV
K		Transport Province of KwaZulu-Natal		REGION: ALL
1)	Application Nun	nber: APP0166379	2)	Gazette Number: LGKZNG35-2023-NOV
1 I	Applicant: PA M ID NO. 54081508 Association: CL		4)	Applicant Address: 2390 NTSIBA ROAD CLERMONT DURBAN 3610
	Existing Licence ID NO. 51011355	e Holder: PM MKHIZE 571082	6)	Existing Licence Holder Address: 2390 NTSIBA ROAD CLERMONT KWAZULU-NATAL
7) -	Type of applicat	ion: RENEWAL AND DECEASED TRANSFER	8)	3610 Operating Licence Number: LGKZN1503001945
,	Vehicle Type: M		8) 10)	1 X 15 (SEATED) + 0 (STANDING)
	Region: DURBA		10,	
12.1	2206PC2206RK0	0048113 - KWADABEKA KK HOSTEL TO PINETOWN		
12.2	RIGHT INTO CRO STREET INTO HI LAUTH STREET 1ST AVENUE TU	OMPTON STREET TURN RIGHT INTO UNION LANE TURN LEF	T INTO (JRN LEFT EPSTONI	IN DINKELMAN ROAD TURN RIGHT INTO SHEPSTONE ROAD TURN SLENUGIE ROAD JOIN MOODIE STREET TURN LEFT INTO HILL INTO MOODIE STREET JOIN GLENUGIE ROAD TURN RIGHT INTO E ROAD TURN RIGHT INTO DUNKELMAN ROAD TURN RIGHT INTO IANK.
	TURN LEFT INTO RICHMOND ROA AND RETURN AL TURN RIGHT INTI INTO LAUGHT S' JOIN HILLCLIMB WESTMEAD / BA SHEPSTONE RC OLD MAIN ROAD	D CROMPTON STREET TURN RIGHT INTO LAUTH STREET T UD TURN RIGHT INTO TRAFFORD STREET JOIN GOODWOOD ONG THE SAME ROUTE TO KK TAXI RANK. (11) KK TO WES TO 12TH STREET JOIN DINKELMAN ROAD TURN RIGHT INTO TREET TURN LEFT INTO GLENUGIE ROAD TURN RIGHT INTO ROAD TO MONZA ROAD TO A DESIGNATED TAXI STOP AND KERYFROM KK TAXI RANK TURN LEFT INTO NORTH ROAD DAD TURN RIGHT INTO CROMPTON STREET TURN RIGHT INTO RICHMOND ROAD TURN RIGHT INTO ALEXANDE ROAD, TU	URN LEF D ROAD T TMEAD / D SHEPST O OLD M. D RETUR TURN R TURN R TO LAUG JRN LEFT	ET, JOIN DINKELMAN ROAD TURN RIGHT INTO SHEPSTONE ROAD I INTO GLENUGIE ROAD TURN RIGHT INTO OLD MAIN ROAD, URN LEFT INTO MAHOGANY ROAD TO A DESIGNATED TAXI STOP METROFILE FROM KK TAXI RANK TURN LEFT INTO NORTH ROAD ONE ROAD TURN RIGHT INTO CROMPTON STREET TURN RIGHT AIN ROAD TURN RIGHT INTO CROMPTON STREET TURN RIGHT AIN ROAD RICHMOND ROAD TURN RIGHT INTO TRAFFORD STREET N ALONG THE SAME ROUTE TO KK TAXI RANK. (111) KK TO GHT INTO 3RD AVENUE JOIN DINKELMAN ROAD TURN RIGHT INTO HT ROAD, TURN LEFT INTO GLENUGIE ROAD, TURN RIGHT INTO INTO MALCOM ROAD TURN RIGHT INTO CIRCUIT ROAD TURN AXI STOP AND RETURN ALONG THE SAME ROUTE TO KK TAXI
12.3	2206PB2206RK0	0048116 - CLERMONT TO PINETOWN		
	STREET, TURN F RANK AND RETU	RIGHT INTO UNION LANE, TURN LEFT INTO GLENUGIE ROA JRN WITH HILL STREET TURN LEFT INTO MOODIE STREET	d Join M Join Gle	COAD JOIN SHEPSTONE ROAD, TURN RIGHT INTO CROMPTON OODIE, TURN RIGHT INTO HILL STREET INTO HILL STREET TAXI NUGIE ROAD TURN RIGHT INTO LAUGHT STREET, TURN LEFT AD CLERMONT ROAD JOIN CLERMONT ROAD TURN RIGHT INTO
12.4	2206PB2206R400	0048117 - CLERMONT TO WESTMEAD		
	FROM CLERMONT TAXI RANK TURN RIGHT INTO CLERMONT ROAD JOIN POSSELT ROAD SHEPSTONE ROAD, TURN RIGHT INTO CROMPTON STRE TURN RIGHT INTO LAUGHT STREET TURN LEFT INTO GLENUGIE ROAD, TURN LEFT INTO OLD MAIN ROAD, JOIN RICHMOND ROAD, TURN RIGHT IN TRAFFORD ROAD JOIN GOODWOOD ROAD, TURN LEFT INTO MAHOGANY ROAD A TO A DESIGNATED TAXI STOP AND RETURN ALONG THE SAME ROUTE TO CLERMONT TAXI RANK. (II)CLERMONT TO WESTMEAD/ METTOFILE AND RETURN FROM CLERMONT TAXI RANK TURN RIGHT INTO CLERMONT ROAD JOIN POSSELT ROAD JOIN SHEPSTONE ROAD TURN RIGHT INTO CROMPTON STREET TURN RIGHT INTO LAUGHT STREET TURN LEFT INTO GLENUGIE ROAD TURN RIGHT INTO OLD MAIN ROAD JOIN RICHMOND ROAD TURN RIGHT INTO TRAFFORD ROAD JOIN HILLCLIMB ROAD MONZA ROAD TO A DESIGNATED TAXI STOP AND RETURN TO CLERMONT TAXI RANK ALONG THE SAME ROUTE. (III) CLERMONT TO WESTMEAD/BAKERY AND RETURN FROM CLERMONT TAXI RANK TURN RIGHT INTO CLEMONT ROAD JOIN POSSELT ROAD JOIN SHEPSTONE RO TURN RIGHT INTO CROMPTON STREET TURN RIGHT INTO LUGHT STREET TURN RIGHT INTO CREMPTON STREET TURN RIGHT INTO OLD MAIN ROAD JOIN RICHMOND ROAD JURN RIGHT INTO OLD MAIN ROAD TO AL URAN RIGHT INTO CLERMONT ROAD JOIN POSSELT ROAD JOIN SHEPSTONE RO TURN RIGHT INTO CROMPTON STREET TURN RIGHT INTO LEGATO TURN RIGHT INTO CLEMONT ROAD JOIN POSSELT ROAD JOIN SHEPSTONE RO JOIN RICHMOND ROAD TURN RIGHT INTO ALEXANDER ROAD TURN LEFT TOR ALCOM ROAD TURN RIGHT INTO CLRUIT ROAD TURN RIGHT INTO CLERMONT TAXI RANK TURN RIGHT INTO CLERMONT ROAD TURN RIGHT INTO CLERMONT ROAD TURN RIGHT INTO CLRUIT ROAD TURN RIGHT INTO CLARK ROAD TURN LEFT INTO ALEXANDER ROAD TO A DES			
12.5	21004R2206RK0	0048118 - CLERMONT TO DURBAN		
	ROAD, TURN RIO ALIWAL STREET UNIVERSITY AVI ROAD ONTO N3	3HT INTO M13 JOIN N3, WESTERN FREE WAY, TURN RIGHT , TURN LEFT INTO PINE STREET, TURN RIGHT INTO RUSSE ENUE TURN RIGHT INTO RANK NO.231 WARWICK AVENUE A OFF RAMP AND USE SAME ROUTE TO CLERMONT TAXI RA	INTO GR LL STRE AND RET	ROAD, TURN LEFT INTO OTTO VOLEK ROAD JOIN STAPLETON EY STREET, TURN LEFT INTO WEST STREET, TURN LEFT INTO ET, TURN LEFT INTO LEOPOLD STREET, JOIN MARKET STREET, JRN WITH WARWICK AVENUE, TURN LEFT INTO CANNONGATE
12.6	2206PC2206RK0	0048107 - KWADABEKA TO PINETOWN		
	TURN RIGHT INT JOINING MOODI STREET JOIN ST	TO SHEPSTONE ROAD, TURN RIGHT INTO CROMPTON STRI E STREET, TURN LEFT INTO HILL STREET, INTO HILL STREI	EET, TUR ET TAXI F REET, TU	NAD, TURN LEFT INTO 3RD AVENUE, JOINING DINKELMAN ROAD, N RIGHT INTO UNION LANE, TURN LEFT INTO GLENUGIE ROAD AANK AND RETURN WITH HILL STREET, TURN LEFT INTO MOODIE RN LEFT INTO CROMPTON STREET, TURN LEFT INTO SHEPSTONE ROCEED TO KWA-DABEKA "A" TAXI RANK.
12.7	2206PC21004R0	0048108 - KWADABEKA TO DURBAN		
	JOINING OTTO V TURN LEFT INTO INTO LEOPOLD	/OLEK ROAD, JOIN STAPLETON ROAD, JOIN M13, JOIN N3 T) WEST STREET, TURN LEFT INTO ALIWAL STREET, TURN L STREET, TO CITY MARKET, UNIVERSITY AVENUE TURN RIG LEFT INTO CANNONGATE ROAD ALONG N3 OFF RAMP AND	URN RIG EFT INTO	DAD, TURN RIGHT INTO 3RD AVENUE JOIN DINKELMAN ROAD, HT INTO WESTERN FREEWAY, TURN RIGHT INTO GREY STREET O PINE STREET, TURN RIGHT INTO RUSSEL STREET, TURN LEFT RANK NO. 231 WARWICK AVENUE AND RETURN WITH WARWICK HE SAME ROUTE IN THE OPPOSITE DIRECTION AND PROCEED TO

2	Departmen Transport		GAZETTE LGKZNG35-2023-NOV
		of KwaZulu-Natal	REGION: ALL
2.8	2206PC2206RK00048110 - KWAE	DABEKA TO PINETOWN	
	ROAD, TURN RIGHT INTO SHEP JOIN MOODIE STREET, TURN RI JOIN GLENUGIE ROAD, TURN R	STONE ROAD, TURN RIGHT CROMPTON STRE IGHT INTO HILL STREET, INTO HILL TAXI RANK IGHT INTO LAUTH STREET, TURN LEFT INTO (IT INTO NORTH ROAD, TURN RIGHT INTO 3RD AVENUE JOIN DINKELMAN ET, TURN RIGHT INTO UNION LANE, TURN LEFT INTO GLENUGIE ROAD (AND RETURN WITH HILL STREET, TURN LEFT INTO MOODIE STREET ROMPTON STREET, TURN LEFT INTO SHEPTONE ROAD, TURN RIGHT DAD AND PROCEED TO KWA-DABEKA "D" TAXI RANK.
2.9	2206PC21004R00048111 - KWAD	ABEKA D TO DURBAN	
	ROAD, JOIN OTTO VOLEK ROAD INTO WEST STREET TURN LEFT STREET TURN RIGHT INTO CITY) JOIN STAPLETON ROAD, TURN LEFT TO M13 TINTO ALIWAL STREET TURN LEFT INTO PINE (MARKET UNIVERSITY AVENUE TURN RIGHT	IT INTO NORTH ROAD TURN RIGHT INTO 3RD AVENUE JOIN DINKELMAN JOIN WESTERN FREE WAY, TURN RIGHT INTO GREY STREET TURN LEFT STREET, TURN RIGHT INTO RUSSEL STREET TURN LEFT INTO LEOPOLD INTO RANK NO.231 WARWICK AVENUE AND RETURN WITH WARWICK SING THE SAME ROUTE IN THE OPPOSITE DIRECTION AND PROCEED TO
2.10	2206PC21004R00048112 - KWAD	ABEKA KK HOSTEL TO DURBAN	
	ROAD TURN RIGHT INTO M13 JO TURN LEFT INTO ALIWAY STREI MARKET, UNIVERSITY AVENUE	DIN N3 TURN RIGHT INTO WESTERN FREEWA' ET TURN LEFT INTO PINE STREET, TURN RIGH TURN RIGHT INTO RANK NO.231/ WARWICK A	STREET JOIN DINKELMAN ROAD OTTO VOLEK ROAD JOIN STAPLETON (, TURN RIGHT INTO GREY STREET TURN LEFT INTO WEST STREET HT INTO RUSSEL STREET, TURN LEFT INTO LEOPOLD STREET, TO CITY VENUE AND RETURN AND RETURN WITH WARWICK AVENUE TURNING ROUTE PROCEEDING TO KK HOSTEL TAXI RANK.
2.11	2206PB21004R00048115 - CLERI	MONT TO DURBAN	
	M13 JOIN N3, WESTERN FREE V INTO PINE STREET, TURN RIGH	VAY TURN RIGHT INTO GREY STREET TURN L T INTO RUSSEL STREET, TURN LEFT INTO LE JE AND RETURN WITH WARWICK AVENUE TUI	T INTO OTTO VOLEK ROAD JOIN STAPLETON ROAD, TURN RIGHT INTO EFT INTO WEST STREET TURN LEFT INTO ALIWAL STREET TURN LEFT OPOLD, JOIN MARKET STREET, UNIVERSITY AVENUE TURN RIGHT INTO RN LEFT INTO CANNONGATE ROAD INTO N3 OFF RAMP AND USE SAME
2.12	2) ON THE INBOUND TRIP TO DI AVENUE TAXI RANK NO.231 3) ON THE TRIP TO MOLWENI W 4) ENTRY OR RANKING ON PRIN MUST BE SUPPLIED TO THE BO 5) WITHOUT HAVING ENTERED ACT 2000, THE PICKING UP OR : 6) AT RANKS, WHETHER ON-ST RANK, EXCESS VEHICLES MUS 7)RANK PERMITS OR LETTERS TOWNS AND CITIES AND IN PAR 8) THE ALLOCATION OF ANY RC GOOD FAITH AND THAT SUCH F CONFLICT DUE TO IT HAVING B	ABLE TO ALL ROUTES: D UP AND/OR SET DOWN ONLY AT DESIGNAT JRBAN, NO PASSENGERS MAY BE PICKED UP YEBANK, NO PASSENGERS MAY BE SET DOW /ATE PROPERTY IS NOT PERMITTED WITHOUT ARD. INTO AN AGREEMENT WITH OTHER OPERATO SETTING OF PASSENGERS ON SUCH AGREEN REET OR OFF-STREET, ONLY THE TAXIS THAT I HOLD ELSEWHERE. OF AUTHORITY MUST BE PRODUCED IN RESS RTICULAR INTER-PROVINCIAL DESTINATIONS. JUTE OR PORTION OF ROUTE IS SUBJECT TO SOUTE WILL BE INVALID SHOULD IT TRANSPIRE	THE WRITTEN PERMISSION OF THE LANDLORD, A COPY OF WHICH IRS ON A COMMON ROUTE, AS CONTEMPLATED BY SECTION 88(2) OF IENT MUST BE SUPPLIED TO THE BOARD. CAN BE ACCOMADATED IN THE DEMARCATED AREA MAY OCCUPY THE ECT OF ALL RANKS IN MUNICIPAL AREAS, IN PARTICULAR MAJOR THE CONDITION THAT IT HAS BEEN APPROVED AND ALLOCATED IN IE THAT THE ROUTE OR PORTION THERE OF WILL, OR HAS CAUSED ALSE INFORMATION SUPPLIED TO THE BOARD OR AS RESULT OF AN
	9) THE VEHICLE MUST BE COVE	RED BY MOTOR VEHICLE INSURANCE AS WE	
12.13	ROAD, JOIN OTTO VOLEK ROAD LEFT INTO WEST STREET, TURI LEOPOLD STREET, TURN RIGH	IK, PASSING KWADABEKA CLINIC TURN RIGHT), JOIN STAPLETON ROAD, TURN LEFT TO M13 N LEFT INTO ALIWAL STREET, TURN LEFT INT I INTO CITY MARKET, UNIVERSITY AVENUE, T INTO CANNONGATE ROAD ALONG N3 OFF R/	INTO NORTH ROAD, TURN RIGHT INTO 3RD AVENUE, JOIN DINKLEMAN , JOIN N3, WESTERN FREE WAY, TURN RIGHT INTO GREY STREET, TURN D PINE STREET, TURN RIGHT INTO RUSSEL STREET, TURN LEFT INTO URN RIGHT INTO RANK NO. 231 WARWICK AVENUE AND RETURN WITH MP AND USING THE SAME ROUTE IN THE OPPOSITE DIRECTION AND
2.14	2206PC2206LS00050243 - KK HC	OSTEL TO DURBAN	
	STAPLETON ROAD, TURN RIGH STREET, TURN LEFT INTO AILW TO CITY MARKET, UNIVERSITY	T INTO M13 JOIN N3, TURN RIGHT INTO WEST AL STREET, TURN LEFT INTO PINE STREET, T	STREET JOIN DINKELMAN ROAD JOIN OTTO VOLEK ROAD, JOIN ERN FREEWAY, TURN RIGHT INTO GREY STREET, TURN LEFT INTO WEST URN RIGHT INTO RUSSEL STREET, TURN LEFT INTO LEOPOLD STREET, ARWICK AVENUE AND RETURN WITH WARWICK AVENUE TURNING LEFT TE PROCEEDING TO KK HOSTEL TAXI RANK.
2.15	2206PC2206RK00050246 - KK HC		
	TURN RIGHT INTO CROMPTON HILL STREET INTO HILL STREET INTO LAUTH STREET, TURN LEF	STREET, TURN RIGHT INTO UNION LANE, TUR TAXI RANK AND RETURN WITH HILL STREET	EET, JOIN DINKELMAN ROAD, TURN RIGHT INTO SHEPSTONE ROAD, N LEFT INTO GLENUGIE ROAD, JOIN MOODIE STREET, TURN LEFT INTO , TURN LEFT INTO MOODIE STREET, JOIN GLENUGIE ROAD, TURN RIGHT) SHEPSTORE ROAD, TURN RIGHT INTO DINKELMAN ROAD, TURN RIGHT TO KK TAXI RANK.
2.16	2206LS2206RK00050252 - DURB	AN TO PINETOWN	
			DIN M13 TO JOIN UNDERWOOD ROAD TURN INTO CAVERSHAME TURN TREET TAXI RANK AND RETURN ALONG THE SAME ROUTE IN REVERSE
2.17	2206LS2206P900050254 - DURB	AN TO WESTVILLE PRISON	

		transport	CAZETTE
25		transport Department:	GAZETTE
1		Transport	LGKZNG35-2023-NOV
	Sanaure State	Province of KwaZulu-Natal	REGION: ALL
12.18	2206PC21004R0	0048109 - KWADABEKA A TO DURBAN	
	JOINING OTTO V TURN LEFT INTO INTO LEOPOLD	VOLEK ROAD, JOIN STAPLETON ROAD, D WEST STREET, TURN LEFT INTO ALIV STREET, TO CITY MARKET, UNIVERSIT LEFT INTO CANNONGATE ROAD ALON(L TURN LEFT INTO NORTH ROAD, TURN RIGHT INTO 3RD AVENUE JOIN DINKELMAN ROAD, JOIN M13, JOIN N3 TURN RIGHT INTO WESTERN FREEWAY, TURN RIGHT INTO GREY STREET VAL STREET, TURN LEFT INTO PINE STREET, TURN RIGHT INTO RUSSEL STREET, TURN LEFT Y AVENUE TURN RIGHT INTO RANK NO. 231 WARWICK AVENUE AND RETURN WITH WARWICK S N3 OFF RAMP AND USING THE SAME ROUTE IN THE OPPOSITE DIRECTION AND PROCEED TO
12.19	21004R2206RK0	0048119 - CLERMONT TO PINETOWN	
	FROM CLERMON STREET, TURN TAXI RANK.	NT TAXI RANK TURN RIGHT INTO CLER RIGHT INTO UNION LANE, TURN LEFT I	MONT ROAD JOIN POSSELT ROAD JOIN SHEPSTONE ROAD, TURN RIGHT INTO CROMPTON NTO GLENUGIE ROAD JOIN MOODIE STREET, TURN RIGHT INTO HILL STREET INTO HILL STREET
	RETURN		
	FROM HILL STR STREET, TURN RANK.	EET TURN LEFT INTO MOODIE STREET LEFT INTO SHEPSTONE ROAD JOIN PC	JOIN GLENUGIE ROAD, TURN RIGHT INTO LAUTH STREET, TURN LEFT INTO CROMPTON SSELT ROAD JOIN CLERMONT ROAD TURN RIGHT INTO NORTH ROAD TO CLERMONT TAXI
12.20	21004R2206P90	0048120 - CLERMONT TO WESTMEAD	
	TURN RIGHT IN TRAFFORD ROA	TO LAUGHT STREET, TURN LEFT INTO	ROAD JOIN POSSELT ROAD JOIN SHEPSTONE ROAD, TURN RIGHT INTO CROMPTON STREET, GLENUGIE ROAD, TURN LEFT INTO OLD MAIN ROAD, JOIN RICHMOND ROAD, TURN RIGHT INTO I INTO MAHOGANY ROAD A TO A DESIGNATED TAXI STOP AND RETURN ALONG THE SAME
	STREET, TURN	RIGHT INTO LAUTH STREET, TURN LEF	MONT ROAD JOIN POSSELT ROAD JOIN SHEPSTONE ROAD, TURN RIGHT INTO CROMPTON T INTO GLENUGIE ROAD, TURN RIGHT INTO OLD MAIN ROAD JOIN RICHMOND ROAD, TURN 'O MONZA TO A DESIGNATED TAXI STOP AND RETURN TO CLERMONT TAXI RANK ALONG THE
	TURN RIGHT IN ALEXANDER RC	TO LAUTH STREET, TURN LEFT INTO G DAD, TURN LEFT TO MALCOLM ROAD, T	MONT ROAD JOIN POSSELT ROAD SHEPSTONE ROAD, TURN RIGHT INTO CROMPTON STREET, LENUGIE ROAD TURN RIGHT INTO OLD MAIN ROAD JOIN RICHMOND ROAD, TURN RIGHT INTO URR RIGHT INTO CIRCUIT ROAD, TURN RIGHT INTO CLARK ROAD, TURN LEFT INTO ALEXANDER DNG THE SAME ROUTE TO CLERMONT TAXI RANK.
12.21	2206PC2206RK0	00050236 - KWADABEKA A TO PINETOW	Ν
	TURN RIGHT IN JOINING MOODI STREET JOIN G	TO SHEPSTONE ROAD, TURN RIGHT IN E STREET, TURN LEFT INTO HILL STRE LENUGIE ROAD TURN RIGHT INTO LAU	L TURN LEFT INTO NORTH ROAD, TURN LEFT INTO 3RD AVENUE JOINING DINKELMAN ROAD, TO CROMPTON STREET, TURN RIGHT INTO UNION LANE, TURN LEFT INTO GLENUGIE ROAD IET, INTO HILL STREET TAXI RANK AND RETURN WITH HILL STREET, TURN LEFT INTO MOODIE TH STREET, TURN LEFT INTO CROMPTON STREET, TURN LEFT INTO SHEPSTONE ROAD TURN H ROAD, AND PROCEED TO KWA-DABEKA A TAXI RANK.
12.22	2206PC2206RK0	00050238 - KWADABEKA D TO PINETOW	Ν
	ROAD, TURN RI ROAD JOIN MOO STREET JOIN G	GHT INTO SHEPSTONE ROAD, TURN RI DDIE STREET, TURN RIGHT INTO HILL S LENUGIE ROAD, TURN RIGHT INTO LAU	BEKA CLINIC TURN RIGHT INTO NORTH ROAD, TURN RIGHT INTO 3RD AVENUE JOIN DINKELMAN GHT INTO CROMPTON STREET, TURN RIGHT INTO UNION LANE, TURN LEFT INTO GLENUGIE STREET, INTO HILL TAXI RANK AND RETURN WITH HILL STREET, TURN LEFT INTO MOODIE ITH STREET, TURN LEFT INTO CROMPTON STREET, TURN LEFT INTO SHEPSTONE ROAD, TURN AVENUE, LEFT INTO NORTH ROAD AND PROCEED TO KWA DABEKA "D" TAXI RANK.
12.23	2206PC2206RK0	00050247 - KK HOSTEL TO WESTMEAD	
	TURN LEFT INTO RICHMOND ROA	O CROMPTON STREET, TURN RIGHT IN	URN RIGHT INTO 12TH STREET, JOIN DINKELMAN ROAD, TURN RIGHT INTO SHEPSTONE ROAD, TO LAUTH STREET, TURN LEFT INTO GLENUGIE ROAD, TURN RIGHT INTO OLD MAIN ROAD, ET, JOIN GOODWOOD ROAD, TURN LEFT INTO MAHOGANY ROAD TO A DESIGNATED TAXI STOP ANK.
	ROAD, TURN RI GLENUGIE ROA	GHT INTO SHEPSTONE ROAD, TURN RI D, TURN RIGHT INTO OLD MAIN ROAD,	'URN RIGHT INTO 12TH STREET JOIN DINKELMAN GHT INTO CROMPTON STREET, TURN RIGHT INTO LAUGHT STREET, TURN LEFT INTO RICHMOND ROAD, TURN RIGHT INTO TRAFFORD STREET JOIN HILLCLIMB ROAD, TO MONZA ONG THE SAME ROUTE TO KK TAXI RANK.
	ROAD, TURN RI ROAD, TURN RI INTO CIRCUIT R	GHT INTO SHEPSTONE ROAD, TURN RI GHT INTO OLD MAIN ROAD, RICHMOND	'URN RIGHT INTO 3RD AVENUE JOIN DINKELMAN GHT INTO CROMPTON STREET, TURN RIGHT INTO LAUGHT ROAD, TURN LEFT INTO GLENUGIE ROAD, TURN RIGHT INTO ALEXANDER ROAD, TURN LEFT INTO MALCOM ROAD, TURN RIGHT TURN LEFT UNTO ALEXANDER ROAD TO A DESIGNATED TAXI STOP, AND RETURN ALONG THE

×		4		~
1		transport		GAZETTE
9		Department: Transport		LGKZNG35-2023-NOV
4	And and a sum	Province of KwaZulu-Natal		REGION: ALL
1)	Application Nun	nber: APP0166380	2)	Gazette Number: LGKZNG35-2023-NOV
3)	Applicant: PA M ID NO. 54081508 Association: CL		4)	Applicant Address: 2390 NTSIBA ROAD CLERMONT 3610
5)	Existing Licence ID NO. 51011355	a Holder: PM MKHIZE 571082	6)	Existing Licence Holder Address: 2390 NTSIBA ROAD CLERMONT KWAZULU-NATAL
	Type of applicat	ion: RENEWAL AND DECEASED TRANSFER	•	3610 Operating Licence Number: LGKZN1503002003
7) 9)	Vehicle Type: M		8) 10)	1 X 15 (SEATED) + 0 (STANDING)
3, 11)	Region: DURBA		10)	
12.1	2206PC2206RK0	0048113 - KWADABEKA KK HOSTEL TO PINETOWN		
12.2	RIGHT INTO CRO STREET INTO HI LAUTH STREET 1ST AVENUE TU	DMPTON STREET TURN RIGHT INTO UNION LANE TURN LE LL STREET TAXI RANK AND RETURN WITH HILL STREET T	EFT INTO (URN LEFT HEPSTON	IN DINKELMAN ROAD TURN RIGHT INTO SHEPSTONE ROAD TURN GLENUGIE ROAD JOIN MOODIE STREET TURN LEFT INTO HILL TINTO MOODIE STREET JOIN GLENUGIE ROAD TURN RIGHT INTO E ROAD TURN RIGHT INTO DUNKELMAN ROAD TURN RIGHT INTO RANK.
	TURN LEFT INTO RICHMOND ROA AND RETURN AI TURN RIGHT INTI INTO LAUGHT S JOIN HILLCLIMB WESTMEAD / BA SHEPSTONE RC OLD MAIN ROAE	D CROMPTON STREET TURN RIGHT INTO LAUTH STREET D TURN RIGHT INTO TRAFFORD STREET JOIN GOODWOC ONG THE SAME ROUTE TO KK TAXI RANK. (11) KK TO WE TO 12TH STREET JOIN DINKELMAN ROAD TURN RIGHT INT TREET TURN LEFT INTO GLENUGIE ROAD TURN RIGHT IN ROAD TO MONZA ROAD TO A DESIGNATED TAXI STOP AN KERYFROM KK TAXI RANK TURN LEFT INTO NORTH ROAT DA TURN RIGHT INTO CROMPTON STREET TURN RIGHT I RICHMOND ROAD TURN RIGHT INTO ALEXANDE ROAD.	TURN LEF DD ROAD STMEAD / O SHEPS TO OLD M ND RETUR D, TURN R NTO LAUC TURN LEF	ET, JOIN DINKELMAN ROAD TURN RIGHT INTO SHEPSTONE ROAD TINTO GLENUGIE ROAD TURN RIGHT INTO OL MAIN ROAD, FURN LEFT INTO MAHOGANY ROAD TO A DESIGNATED TAXI STOP METROFILE FROM KK TAXI RANK TURN LEFT INTO NORTH ROAD TONE ROAD TURN RIGHT INTO CROMPTON STREET TURN RIGHT AIN ROAD RICHMOND ROAD TURN RIGHT INTO TRAFFORD STREET AIN ROAD RICHMOND ROAD TURN RIGHT INTO TRAFFORD STREET N ALONG THE SAME ROUTE TO KK TAXI RANK, (111) KK TO IGHT INTO 3RD AVENUE JOIN DINKELMAN ROAD TURN RIGHT INTO 5HT ROAD, TURN LEFT INTO GLENUGIE ROAD, TURN RIGHT INTO 1NTO MALCOM ROAD TURN RIGHT INTO CIRCUIT ROAD TURN 'AXI STOP AND RETURN ALONG THE SAME ROUTE TO KK TAXI
12.3		0048116 - CLERMONT TO PINETOWN		
	STREET, TURN I RANK AND RETU INTO CROMPTO	RIGHT INTO UNION LANE, TURN LEFT INTO GLENUGIE RO. JRN WITH HILL STREET TURN LEFT INTO MOODIE STREET	ad Join N Join Gle	ROAD JOIN SHEPSTONE ROAD, TURN RIGHT INTO CROMPTON IOODIE, TURN RIGHT INTO HILL STREET INTO HILL STREET TAXI SNUGIE ROAD TURN RIGHT INTO LAUGHT STREET, TURN LEFT DAD CLERMONT ROAD JOIN CLERMONT ROAD TURN RIGHT INTO
12.4	2206PB2206R40	0048117 - CLERMONT TO WESTMEAD		
	TURN RIGHT INT TRAFFORD ROA ROUTE TO CLEF CLERMONT ROA LEFT INTO GLEN MONZA ROAD T WESTMEAD/BAP TURN RIGHT INT JOIN RICHMONE	TO LAUGHT STREET TURN LEFT INTO GLENUGIE ROAD, TI D JOIN GOODWOOD ROAD, TURN LEFT INTO MAHOGANY MONT TAXI RANK. (II)CLERMONT TO WESTMEAD METR D JOIN POSSELT ROAD JOIN SHEPSTONE ROAD TURN RI IUGIE ROAD TURN RIGHT INTO OLD MAIN ROAD JOIN RIC O A DESIGNATED TAXI STOP AND RETURN TO CLERMONT ERY AND RETURN FROM CLERMONT TAXI RANK TURN RI O CROMPTON STREET TURN RIGHT INTO LAUGHT STREET ROAD TURN RIGHT INTO ALEXANDER ROAD TURN LEFT	JRN LEFT ROAD A T OFILE AND GHT INTC HMOND R TAXI RAN IGHT INTC ET TURN L TO MALC	ROAD SHEPSTONE ROAD, TURN RIGHT INTO CROMPTON STREET INTO OLD MAIN ROAD, JOIN RICHMOND ROAD, TURN RIGHT INTO O A DESIGNATED TAXI STOP AND RETURN ALONG THE SAME I RETURN FROM CLERMONT TAXI RANK TURN RIGHT INTO I CROMPTON STREET TURN RIGHT INTO LAUGHT STREET TURN OAD TURN RIGHT INTO TRAFFORD ROAD JOIN HILLCLIMB ROAD TO IK ALONG THE SAME ROUTE. (III) CLERMONT TO I CLERMONT ROAD JOIN POSSELT ROAD JOIN SHEPSTONE ROAD SLEFT INTO GLENUGIE ROAD TURN RIGHT INTO OLD MAIN ROAD DUN ROAD TURN RIGHT INTO CIRCUIT ROAD TURN RIGHT INTO JOL MENAL NIGHT INTO CIRCUIT ROAD TURN RIGHT INTO JU RETURN ALONG THE SAME ROUTE TO CLERMONT TAXI RANK.
12.5	21004R2206RK0	0048118 - CLERMONT TO DURBAN		
	ROAD, TURN RIG ALIWAL STREET UNIVERSITY AV	GHT INTO M13 JOIN N3, WESTERN FREE WAY, TURN RIGH , TURN LEFT INTO PINE STREET, TURN RIGHT INTO RUSS	T INTO GF ELL STRE AND RET	ROAD, TURN LEFT INTO OTTO VOLEK ROAD JOIN STAPLETON REY STREET, TURN LEFT INTO WEST STREET, TURN LEFT INTO ET, TURN LEFT INTO LEOPOLD STREET, JOIN MARKET STREET, URN WITH WARWICK AVENUE, TURN LEFT INTO CANNONGATE
12.6	2206PC2206RK0	0048107 - KWADABEKA TO PINETOWN		
	TURN RIGHT IN JOINING MOODI STREET JOIN ST	O SHEPSTONE ROAD, TURN RIGHT INTO CROMPTON ST E STREET, TURN LEFT INTO HILL STREET, INTO HILL STR	REET, TUF EET TAXI F IREET, TU	DAD, TURN LEFT INTO 3RD AVENUE, JOINING DINKELMAN ROAD, IN RIGHT INTO UNION LANE, TURN LEFT INTO GLENUGIE ROAD RANK AND RETURN WITH HILL STREET, TURN LEFT INTO MOODIE IRN LEFT INTO CROMPTON STREET, TURN LEFT INTO SHEPSTONE ROCEED TO KWA-DABEKA "A" TAXI RANK.
12.7	2206PC21004R0	0048108 - KWADABEKA TO DURBAN		
	JOINING OTTO V TURN LEFT INTO INTO LEOPOLD	/OLEK ROAD, JOIN STAPLETON ROAD, JOIN M13, JOIN N3) WEST STREET, TURN LEFT INTO ALIWAL STREET, TURN STREET, TO CITY MARKET, UNIVERSITY AVENUE TURN RI LEFT INTO CANNONGATE ROAD ALONG N3 OFF RAMP ANL	TURN RIG LEFT INT GHT INTO	DAD, TURN RIGHT INTO 3RD AVENUE JOIN DINKELMAN ROAD, HT INTO WESTERN FREEWAY, TURN RIGHT INTO GREY STREET O PINE STREET, TURN RIGHT INTO RUSSEL STREET, TURN LEFT RANK NO. 231 WARWICK AVENUE AND RETURN WITH WARWICK HE SAME ROUTE IN THE OPPOSITE DIRECTION AND PROCEED TO

		transport	
23		transport	GAZETTE
A		Department: Transport	LGKZNG35-2023-NOV
	Statione Statis	Province of KwaZulu-Nata	REGION: ALL
12.8	2206PC2206RK0	0048110 - KWADABEKA TO PINETOWN	
	ROAD, TURN RIG JOIN MOODIE ST JOIN GLENUGIE	GHT INTO SHEPSTONE ROAD, TURN F IREET, TURN RIGHT INTO HILL STREE ROAD, TURN RIGHT INTO LAUTH STR	BEKA CLINIC TURN RIGHT INTO NORTH ROAD, TURN RIGHT INTO 3RD AVENUE JOIN DINKELMAN IGHT CROMPTON STREET, TURN RIGHT INTO UNION LANE, TURN LEFT INTO GLENUGIE ROAD T, INTO HILL TAXI RANK AND RETURN WITH HILL STREET, TURN LEFT INTO MOODIE STREET EET, TURN LEFT INTO CROMPTON STREET, TURN LEFT INTO SHEPTONE ROAD, TURN RIGHT E LEFT INTO NORTH ROAD AND PROCEED TO KWA-DABEKA "D" TAXI RANK.
12.9		0048111 - KWADABEKA D TO DURBAN	
	ROAD, JOIN OTT INTO WEST STR STREET TURN F	O VOLEK ROAD JOIN STAPLETON RC EET TURN LEFT INTO ALIWAL STREE RGHT INTO CITY MARKET UNIVERSIT EFT INTO CANNONGATE ROAD ALON	BEKA CLINIC TURN RIGHT INTO NORTH ROAD TURN RIGHT INTO 3RD AVENUE JOIN DINKELMAN AD, TURN LEFT TO M13 JOIN WESTERN FREE WAY, TURN RIGHT INTO GREY STREET TURN LEFT TURN LEFT INTO PINE STREET, TURN RIGHT INTO RUSSEL STREET TURN LEFT INTO LEOPOLD 'AVENUE TURN RIGHT INTO RANK NO.231 WARWICK AVENUE AND RETURN WITH WARWICK G N3 OFF RAMP AND USING THE SAME ROUTE IN THE OPPOSITE DIRECTION AND PROCEED TO
12.10	2206PC21004R0	0048112 - KWADABEKA KK HOSTEL TO	DURBAN
	ROAD TURN RIG TURN LEFT INTO MARKET, UNIVE	6HT INTO M13 JOIN N3 TURN RIGHT IN D ALIWAY STREET TURN LEFT INTO P RSITY AVENUE TURN RIGHT INTO RA	TURN RIGHT INTO 12TH STREET JOIN DINKELMAN ROAD OTTO VOLEK ROAD JOIN STAPLETON TO WESTERN FREEWAY, TURN RIGHT INTO GREY STREET TURN LEFT INTO WEST STREET NE STREET, TURN RIGHT INTO RUSSEL STREET, TURN LEFT INTO LEOPOLD STREET, TO CITY VK NO.231/ WARWICK AVENUE AND RETURN AND RETURN WITH WARWICK AVENUE TURNING AND USING THE SAME ROUTE PROCEEDING TO KK HOSTEL TAXI RANK.
12.11	2206PB21004R00	0048115 - CLERMONT TO DURBAN	
	M13 JOIN N3, WE INTO PINE STRE RANK NO. 231 W	ESTERN FREE WAY TURN RIGHT INTO ET, TURN RIGHT INTO RUSSEL STRE	RMONT ROAD TURN LEFT INTO OTTO VOLEK ROAD JOIN STAPLETON ROAD, TURN RIGHT INTO GREY STREET TURN LEFT INTO WEST STREET TURN LEFT INTO ALIWAL STREET TURN LEFT ET, TURN LEFT INTO LEOPOLD, JOIN MARKET STREET, UNIVERSITY AVENUE TURN RIGHT INTO WARWICK AVENUE TURN LEFT INTO CANNONGATE ROAD INTO N3 OFF RAMP AND USE SAME
12.12 12.13	GENERAL COND 1).PASSENGERS 2) ON THE INBO AVENUE TAXI R. 3) ON THE TRIP 4) ENTRY OR RA MUST BE SUPPL 5) WITHOUT HAN ACT 2000, THE F 6) AT RANKS, W RANK, EXCESS I 7)RANK PERMIN 8) THE ALLOCAT 8) THE ALLOCAT 60OD FAITH AN CONFLICT DUE ERROR.IN SUCF. 1206PC2206LS00 FROM KWADABI ROAD, JOIN OTTI LEFT INTO WESS LEOPOLD STREI WARWICK AVEN PROCEED TO US 2206PC2206LS00 FROM KK TAXI F STAPLETON RO.	UND TRIP TO DURBAN, NO PASSENGI ANK NO.231 TO MOLWENI WYEBANK, NO PASSEN INKING ON PRIVATE PROPERTY IS NO JED TO THE BOARD. JING ENTERED INTO AN AGREEMENT IGKING UP OR SETTING OF PASSENO HETHER ON-STREET OR OFF-STREET VEHICLES MUST HOLD ELSEWHERE. S OR LETTERS OF AUTHORITY MUST IES AND IN PARTICULAR INTER-PRO 10N OF ANY ROUTE OR PORTION OF D THAT SUCH ROUTE WILL BE INVAL TO IT HAVING BEEN APPROVED BASE INSTANCE THE OPERATING LICENCI MUST BE COVERED BY MOTOR VEHI D050241 - KWADABEKA D TO DURBAN EXA D TAXI RANK, PASSING KWADABI TO YOLEK ROAD, JOIN STAPLETON R T STREET, TURN LEFT INTO CANNONGATE I NADABEKA D TAXI RANK. D050243 - KK HOSTEL TO DURBAN EANK TURN LEFT INTO NORTH ROAD, AO, TURN RIGHT INTO NOTH ROAD, AO, TURN NEGT INTO NORTH ROAD, AD, TURN NEGT INTO M13 JOIN N3, T	WN ONLY AT DESIGNATED TAXI RANKS OR TAXI STOPS, WHICH SHALL EXCLUDE BUS STOPS. ERS MAY BE PICKED UPEN ROUTE FROM ENTERING THE N3, UNTIL REACHING UNIVERSITY SERS MAY BE SET DOWN UNTIL REACHING M13. IT PERMITTED WITHOUT THE WRITTEN PERMISSION OF THE LANDLORD, A COPY OF WHICH WITH OTHER OPERATORS ON A COMMON ROUTE, AS CONTEMPLATED BY SECTION 88(2) OF IERS ON SUCH AGREEMENT MUST BE SUPPLIED TO THE BOARD. , ONLY THE TAXIS THAT CAN BE ACCOMADATED IN THE DEMARCATED AREA MAY OCCUPY THE BE PRODUCED IN RESPECT OF ALL RANKS IN MUNICIPAL AREAS, IN PARTICULAR MAJOR
	TO CITY MARKE INTO CANNONG	T, UNIVERSITY AVENUE, TURN RIGHT ATE ROAD ALONG N3 OFF RAMP AND	INTO RANK ON 231/ WARWICK AVENUE AND RETURN WITH WARWICK AVENUE TURNING LEFT USING THE SAME ROUTE PROCEEDING TO KK HOSTEL TAXI RANK.
12.15			
	TURN RIGHT INT HILL STREET IN INTO LAUTH STR INTO 1ST AVENU	O CROMPTON STREET, TURN RIGHT TO HILL STREET TAXI RANK AND RET REET, TURN LEFT INTO CROMPTON S JE, TURN LEFT INTO NORTH ROAD, T	I RIGHT INTO 12TH STREET, JOIN DINKELMAN ROAD, TURN RIGHT INTO SHEPSTONE ROAD, INTO UNION LANE, TURN LEFT INTO GLENUGIE ROAD, JOIN MOODIE STREET, TURN LEFT INTO JRN WITH HILL STREET, TURN LEFT INTO MOODIE STREET, JOIN GLENUGIE ROAD, TURN RIGHT IREET, TURN LEFT INTO SHEPSTONE ROAD, TURN RIGHT INTO DINKELMAN ROAD, TURN RIGHT JRN RIGHT INTO AND INTO KK TAXI RANK.
12.16		0050252 - DURBAN TO PINETOWN	
	LEFT INTO RAIL	WAY STREET TURN LEFT INTO HILL S	F-RAMP, JOIN N3, TO JOIN M13 TO JOIN UNDERWOOD ROAD TURN INTO CAVERSHAME TURN REET AND INTO HILL STREET TAXI RANK AND RETURN ALONG THE SAME ROUTE IN REVERSE
12.17	FROM UNIVERS	ROAD ALONG SPINE ROAD, RIGHT IN E ROAD, TURN TO N3, JOIN WESTERN	SON X AVENUE, LEFT INTO CANNONGATE ROAD, INTO WESTERN FREEWAY (N3) LEFT INTO OFF- TO SPINE ROAD EXT. LEADING TO THE WESTVILLE PRISON. FROM WESTVILLE PRISON TURN FREE WAY, TURN RIGHT TO MARKET STREET, UNIVERSITY AVENUE TURN RIGHT TO RANK

		transport	GAZETTE
2		Department:	_
1		Transport	LGKZNG35-2023-NOV
	SULL SULL	Province of KwaZulu-Natal	REGION: ALL
12.18	2206PC21004R0	0048109 - KWADABEKA A TO DURBAN	
	JOINING OTTO TURN LEFT INTO INTO LEOPOLD	VOLEK ROAD, JOIN STAPLETON ROAD, JOIN M13, JOIN O WEST STREET, TURN LEFT INTO ALIWAL STREET, TU STREET, TO CITY MARKET, UNIVERSITY AVENUE TURI LEFT INTO CANNONGATE ROAD ALONG N3 OFF RAMP	TO NORTH ROAD, TURN RIGHT INTO 3RD AVENUE JOIN DINKELMAN ROAD, N3 TURN RIGHT INTO WESTERN FREEWAY, TURN RIGHT INTO GREY STREET IRN LEFT INTO PINE STREET, TURN RIGHT INTO RUSSEL STREET, TURN LEFT I RIGHT INTO RANK NO. 231 WARWICK AVENUE AND RETURN WITH WARWICK AND USING THE SAME ROUTE IN THE OPPOSITE DIRECTION AND PROCEED TO
12.19	21004R2206RK0	0048119 - CLERMONT TO PINETOWN	
	FROM CLERMO STREET, TURN TAXI RANK.	NT TAXI RANK TURN RIGHT INTO CLERMONT ROAD JO RIGHT INTO UNION LANE, TURN LEFT INTO GLENUGIE	IN POSSELT ROAD JOIN SHEPSTONE ROAD, TURN RIGHT INTO CROMPTON ROAD JOIN MOODIE STREET, TURN RIGHT INTO HILL STREET INTO HILL STREET
	RETURN		
	FROM HILL STR STREET, TURN RANK.	EET TURN LEFT INTO MOODIE STREET JOIN GLENUGI LEFT INTO SHEPSTONE ROAD JOIN POSSELT ROAD JO	E ROAD, TURN RIGHT INTO LAUTH STREET, TURN LEFT INTO CROMPTON IN CLERMONT ROAD TURN RIGHT INTO NORTH ROAD TO CLERMONT TAXI
12.20	21004R2206P90	0048120 - CLERMONT TO WESTMEAD	
	TURN RIGHT IN TRAFFORD ROA	TO LAUGHT STREET. TURN LEFT INTO GLENUGIE ROA	SELT ROAD JOIN SHEPSTONE ROAD, TURN RIGHT INTO CROMPTON STREET, D, TURN LEFT INTO OLD MAIN ROAD, JOIN RICHMOND ROAD, TURN RIGHT INTO INY ROAD A TO A DESIGNATED TAXI STOP AND RETURN ALONG THE SAME
	STREET, TURN	RIGHT INTO LAUTH STREET, TURN LEFT INTO GLENUG	IN POSSELT ROAD JOIN SHEPSTONE ROAD, TURN RIGHT INTO CROMPTON DIE ROAD, TURN RIGHT INTO OLD MAIN ROAD JOIN RICHMOND ROAD, TURN DESIGNATED TAXI STOP AND RETURN TO CLERMONT TAXI RANK ALONG THE
	TURN RIGHT IN ALEXANDER RC	TO LAUTH STREET, TURN LEFT INTO GLENUGIE ROAD	IN POSSELT ROAD SHEPSTONE ROAD, TURN RIGHT INTO CROMPTON STREET, TURN RIGHT INTO OLD MAIN ROAD JOIN RICHMOND ROAD, TURN RIGHT INTO O CIRCUIT ROAD, TURN RIGHT INTO CLARK ROAD, TURN LEFT INTO ALEXANDER ROUTE TO CLERMONT TAXI RANK.
12.21	2206PC2206RK0	0050236 - KWADABEKA A TO PINETOWN	
	TURN RIGHT IN JOINING MOODI STREET JOIN G	TO SHEPSTONE ROAD, TURN RIGHT INTO CROMPTON E STREET, TURN LEFT INTO HILL STREET, INTO HILL S	TO NORTH ROAD, TURN LEFT INTO 3RD AVENUE JOINING DINKELMAN ROAD, STREET, TURN RIGHT INTO UNION LANE, TURN LEFT INTO GLENUGIE ROAD TREET TAXI RANK AND RETURN WITH HILL STREET, TURN LEFT INTO MOODIE RN LEFT INTO CROMPTON STREET, TURN LEFT INTO SHEPSTONE ROAD TURN ROCEED TO KWA-DABEKA A TAXI RANK.
12.22	2206PC2206RK0	0050238 - KWADABEKA D TO PINETOWN	
	ROAD, TURN RI ROAD JOIN MOO STREET JOIN G	GHT INTO SHEPSTONE ROAD, TURN RIGHT INTO CROI DDIE STREET, TURN RIGHT INTO HILL STREET, INTO H LENUGIE ROAD, TURN RIGHT INTO LAUTH STREET, TU	RN RIGHT INTO NORTH ROAD, TURN RIGHT INTO 3RD AVENUE JOIN DINKELMAN MPTON STREET, TURN RIGHT INTO UNION LANE, TURN LEFT INTO GLENUGIE LL TAXI RANK AND RETURN WITH HILL STREET, TURN LEFT INTO MOODIE RN LEFT INTO CROMPTON STREET, TURN LEFT INTO SHEPSTONE ROAD, TURN VTO NORTH ROAD AND PROCEED TO KWA DABEKA TD' TAXI RANK.
12.23	2206PC2206RK0	0050247 - KK HOSTEL TO WESTMEAD	
	TURN LEFT INTO RICHMOND ROA	O CROMPTON STREET, TURN RIGHT INTO LAUTH STRE	O 12TH STREET, JOIN DINKELMAN ROAD, TURN RIGHT INTO SHEPSTONE ROAD, ET, TURN LEFT INTO GLENUGIE ROAD, TURN RIGHT INTO OLD MAIN ROAD, WOOD ROAD, TURN LEFT INTO MAHOGANY ROAD TO A DESIGNATED TAXI STOP
	ROAD, TURN RI GLENUGIE ROA	RANK TURN LEFT INTO NORTH ROAD, TURN RIGHT INT GHT INTO SHEPSTONE ROAD, TURN RIGHT INTO CROI D, TURN RIGHT INTO OLD MAIN ROAD, RICHMOND RO/ SIGNATED TAXI STOP, AND RETURN ALONG THE SAME	MPTON STREET, TURN RIGHT INTO LAUGHT STREET, TURN LEFT INTO AD, TURN RIGHT INTO TRAFFORD STREET JOIN HILLCLIMB ROAD, TO MONZA
	ROAD, TURN RI ROAD, TURN RI INTO CIRCUIT R	GHT INTO OLD MAIN ROAD, RICHMOND ROAD, TURN R	O 3RD AVENUE JOIN DINKELMAN /IPTON STREET, TURN RIGHT INTO LAUGHT ROAD, TURN LEFT INTO GLENUGIE IGHT INTO ALEXANDER ROAD, TURN LEFT INTO MALCOM ROAD, TURN RIGHT FO ALEXANDER ROAD TO A DESIGNATED TAXI STOP, AND RETURN ALONG THE

		transport Department: Transport Province of KwaZulu-Natal		GAZETTE LGKZNG35-2023-NOV REGION: ALL	
1)	Application Nur	nber: APP0166425	2)	Gazette Number: LGKZNG35-2023-NOV	
· /	Applicant: BM K ID NO. 36010753 Association: CL		4)	Applicant Address: 2134 MAIN AVENUE CLERMONT 3610	
	Existing Licence ID NO. NOT APP	9 Holder: NOT APPLICABLE PLICABLE	6)	Existing Licence Holder Address: NOT APPLICABLE	
7)	Type of applicat	ion: NEW OPERATING LICENCE	8)	Operating Licence Number: LGKZN1503001287	
	Vehicle Type: M	INIBUS TAXI	10)	1 X 9-16 (SEATED) + 0 (STANDING)	
11)	Region: DURBA	N WEST			
12.1	21004R2206RK0	0048118 - CLERMONT TO DURBAN			
	ROAD, TURN RIU ALIWAL STREET UNIVERSITY AV ROAD ONTO N3	3HT INTO M13 JOIN N3, WESTERN FREE WAY, TURN RIGH , TURN LEFT INTO PINE STREET, TURN RIGHT INTO RUSS ENUE TURN RIGHT INTO RANK NO.231 WARWICK AVENUE OFF RAMP AND USE SAME ROUTE TO CLERMONT TAXI R	T INTO GF ELL STRE AND RET	ROAD, TURN LEFT INTO OTTO VOLEK ROAD JOIN STAPLETON REY STREET, TURN LEFT INTO WEST STREET, TURN LEFT INTO ET, TURN LEFT INTO LEOPOLD STREET, JOIN MARKET STREET, URN WITH WARWICK AVENUE, TURN LEFT INTO CANNONGATE	
12.2	 2 1004R2206P900048121 - CONDITIONS GENERAL CONDITIONS APPLICABLE TO ALL ROUTES: 1).PASSENGERS MAY BE PICKED UP AND/OR SET DOWN ONLY AT DESIGNATED TAXI RANKS OR TAXI STOPS.WHICH SHALL EXCLUDE BUS STOPS. 2) ON THE INBOUND TRIP TO DURBAN, NO PASSENGERS MAY BE PICKED UPEN ROUTE FROM ENTERING THE N3, UNTIL REACHING UNIVERSITY AVENUE TAXI RANK NO.231 3) ON THE TRIP TO MOLWENI WYEBANK, NO PASSENGERS MAY BE SET DOWN UNTIL REACHING M13. 4) ENTRY OR RANKING ON PRIVATE PROPERTY IS NOT PERMITTED WITHOUT THE WRITTEN PERMISSION OF THE LANDLORD, A COPY OF WHICH MUST BE SUPPLIED TO THE BOARD. 5) WITHOUT HAVING ENTERED INTO AN AGREEMENT WITH OTHER OPERATORS ON A COMMON ROUTE, AS CONTEMPLATED BY SECTION 88(2) OF ACT 2000, THE PICKING UP OR SETTING OF PASSENGERS ON SUCH AGREEMENT MUST BE SUPPLIED TO THE BOARD. 6) AT RANKS, WHETHER ON-STREET OR OFF-STREET, ONLY THE TAXIS THAT CAN BE ACCOMADATED IN THE DEMARCATED AREA MAY OCCUPY TH RANK. EXCESS VEHICLES MUST HOLD ELSEWHERE. 7)RANK PERMITS OR LETTERS OF AUTHORITY MUST BE PRODUCED IN RESPECT OF ALL RANKS IN MUNICIPAL AREAS, IN PARTICULAR MAJOR TOWNS AND CITIES ON DUT FOR PORTION OF ROUTE IS SUBJECT TO THE CONDITION THAT IT HAS BEEN APPROVED AND ALLOCATED IN GOOD FAITH AND THAT SUCH ROUTE OR PORTION OF ROUTE IS SUBJECT TO THE CONDITION THAT IT HAS BEEN APPROVED AND ALLOCATED IN GOOD FAITH AND THAT SUCH ROUTE WILL BE INVALID SHUDLD IT TRANSPIRE THAT THE ROUTE OR PORTION THERE OF WILL, OR HAS CAUSED CONFLICT DUE TO IT HAVING BEEN APPROVED BASED ON INCORRECT OF FALSE INFORMATION SUPPLIED TO THE BOARD. 				
12.3	,	MUST BE COVERED BY MOTOR VEHICLE INSURANCE AS 0050241 - KWADABEKA D TO DURBAN	WEEL NO		
	ROAD, JOIN OT LEFT INTO WES LEOPOLD STRE WARWICK AVEN	O VOLEK ROAD, JOIN STAPLETON ROAD, TURN LEFT TO T STREET, TURN LEFT INTO ALIWAL STREET, TURN LEFT ET, TURN RIGHT INTO CITY MARKET, UNIVERSITY AVENU	M13, JOIN INTO PINE E, TURN R	NORTH ROAD, TURN RIGHT INTO 3RD AVENUE, JOIN DINKLEMAN N3, WESTERN FREE WAY, TURN RIGHT INTO GREY STREET, TURN STREET, TURN RIGHT INTO RUSSEL STREET, TURN LEFT INTO IGHT INTO RANK NO. 231 WARWICK AVENUE AND RETURN WITH ID USING THE SAME ROUTE IN THE OPPOSITE DIRECTION AND	
12.4	2206PC2206LS0	0050243 - KK HOSTEL TO DURBAN			
	STAPLETON RO STREET, TURN TO CITY MARKE INTO CANNONG	AD, TURN RIGHT INTO M13 JOIN N3, TURN RIGHT INTO W LEFT INTO AILWAL STREET, TURN LEFT INTO PINE STREE T, UNIVERSITY AVENUE, TURN RIGHT INTO RANK NO. 231 ATE ROAD ALONG N3 OFF RAMP AND USING THE SAME R	STERN FI T, TURN R WARWIC	ET JOIN DINKELMAN ROAD JOIN OTTO VOLEK ROAD, JOIN REEWAY, TURN RIGHT INTO GREY STREET, TURN LEFT INTO WEST IGHT INTO RUSSEL STREET, TURN LEFT INTO LEOPOLD STREET, K AVENUE AND RETURN WITH WARWICK AVENUE TURNING LEFT CCEEDING TO KK HOSTEL TAXI RANK.	
12.5	2206PC2206RK00050246 - KK HOSTEL TO PINETOWN FROM KK RANK TURN LEFT INTO NORTH ROAD, TURN RIGHT INTO 12TH STREET, JOIN DINKELMAN ROAD, TURN RIGHT INTO SHEPSTONE ROAD, TURN RIGHT INTO CROMPTON STREET, TURN RIGHT INTO UNION LANE, TURN LEFT INTO GLENUGIE ROAD, JOIN MOODIE STREET, TURN LEFT INTO HILL STREET INTO HILL STREET TAXI RANK AND RETURN WITH HILL STREET, TURN LEFT INTO MOODIE STREET, JOIN GLENUGIE ROAD, TURN RIGHT INTO LAUTH STREET, TURN LEFT INTO CROMPTON STREET, TURN LEFT INTO SHEPSTONE ROAD, TURN RIGHT INTO IST AVENUE, TURN LEFT INTO NORTH ROAD, TURN RIGHT INTO AND INTO KK TAXI RANK.				
12.6	2206PC21004R0	0048109 - KWADABEKA A TO DURBAN			
	FROM KWADABEKA A TAXI RANK, PASSING KK HOSTEL TURN LEFT INTO NORTH ROAD, TURN RIGHT INTO 3RD AVENUE JOIN DINKELMAN ROAD, JOINING OTTO VOLEK ROAD, JOIN STAPLETON ROAD, JOIN M13, JOIN AJ TURN RIGHT INTO WESTERN FREEWAY, TURN RIGHT INTO GREY STREET TURN LEFT INTO WEST STREET, TURN LEFT INTO ALIWAL STREET, TURN LEFT INTO PINE STREET, TURN RIGHT INTO RUSSEL STREET, TURN LEFT INTO LEOPOLD STREET, TO CITY MARKET, UNIVERSITY AVENUE TURN RIGHT INTO RANK NO. 231 WARWICK AVENUE AND RETURN WITH WARWICK AVENUE TURN LEFT INTO CANNONGATE ROAD ALONG N3 OFF RAMP AND USING THE SAME ROUTE IN THE OPPOSITE DIRECTION AND PROCEED TO KWA-DABEKA "A" TAXI RANK.				
12.7	21004R2206RK0	0048119 - CLERMONT TO PINETOWN			
	STREET, TURN TAXI RANK.	NT TAXI RANK TURN RIGHT INTO CLERMONT ROAD JOIN F RIGHT INTO UNION LANE, TURN LEFT INTO GLENUGIE RO.	POSSELT F AD JOIN M	ROAD JOIN SHEPSTONE ROAD, TURN RIGHT INTO CROMPTON OODIE STREET, TURN RIGHT INTO HILL STREET INTO HILL STREET	
	RETURN				
				N RIGHT INTO LAUTH STREET, TURN LEFT INTO CROMPTON IT ROAD TURN RIGHT INTO NORTH ROAD TO CLERMONT TAXI	

		transport	GAZETTE
4		Department:	LGKZNG35-2023-NOV
		Transport	REGION: ALL
	AUSSIALLING SALVIS	Province of KwaZulu-Natal	REGION: ALL
12.8	21004R2206P900	0048120 - CLERMONT TO WESTMEAD	
	TURN RIGHT INT TRAFFORD ROA	TO LAUGHT STREET, TURN LEFT INTO GLENUG	DIN POSSELT ROAD JOIN SHEPSTONE ROAD, TURN RIGHT INTO CROMPTON STREET, HE ROAD, TURN LEFT INTO OLD MAIN ROAD, JOIN RICHMOND ROAD, TURN RIGHT INTO IAHOGANY ROAD A TO A DESIGNATED TAXI STOP AND RETURN ALONG THE SAME
	STREET, TURN I	RIGHT INTO LAUTH STREET, TURN LEFT INTO (OAD JOIN POSSELT ROAD JOIN SHEPSTONE ROAD, TURN RIGHT INTO CROMPTON SLENUGIE ROAD, TURN RIGHT INTO OLD MAIN ROAD JOIN RICHMOND ROAD, TURN A TO A DESIGNATED TAXI STOP AND RETURN TO CLERMONT TAXI RANK ALONG THE
	TURN RIGHT INT ALEXANDER RO	TO LAUTH STREET, TURN LEFT INTO GLENUGIE	OAD JOIN POSSELT ROAD SHEPSTONE ROAD, TURN RIGHT INTO CROMPTON STREET, EROAD TURN RIGHT INTO OLD MAIN ROAD JOIN RICHMOND ROAD, TURN RIGHT INTO SHT INTO CIRCUIT ROAD, TURN RIGHT INTO CLARK ROAD, TURN LEFT INTO ALEXANDER SAME ROUTE TO CLERMONT TAXI RANK.
12.9	2206PC2206RK0	0050236 - KWADABEKA A TO PINETOWN	
	TURN RIGHT IN JOINING MOODI STREET JOIN GI	TO SHEPSTONE ROAD, TURN RIGHT INTO CROI E STREET, TURN LEFT INTO HILL STREET, INTO LENUGIE ROAD TURN RIGHT INTO LAUTH STRE	LEFT INTO NORTH ROAD, TURN LEFT INTO 3RD AVENUE JOINING DINKELMAN ROAD, MPTON STREET, TURN RIGHT INTO UNION LANE, TURN LEFT INTO GLENUGIE ROAD D HILL STREET TAXI RANK AND RETURN WITH HILL STREET, TURN LEFT INTO MOODIE ET, TURN LEFT INTO CROMPTON STREET, TURN LEFT INTO SHEPSTONE ROAD TURN , AND PROCEED TO KWA-DABEKA A TAXI RANK.
12.10	2206PC2206RK0	0050238 - KWADABEKA D TO PINETOWN	
	ROAD, TURN RIG ROAD JOIN MOO STREET JOIN GI	GHT INTO SHEPSTONE ROAD, TURN RIGHT INT DDIE STREET, TURN RIGHT INTO HILL STREET, LENUGIE ROAD, TURN RIGHT INTO LAUTH STRI	INIC TURN RIGHT INTO NORTH ROAD, TURN RIGHT INTO 3RD AVENUE JOIN DINKELMAN O CROMPTON STREET, TURN RIGHT INTO UNION LANE, TURN LEFT INTO GLENUGIE INTO HILL TAXI RANK AND RETURN WITH HILL STREET, TURN LEFT INTO MOODIE EET, TURN LEFT INTO CROMPTON STREET, TURN LEFT INTO SHEPSTONE ROAD, TURN LEFT INTO NORTH ROAD AND PROCEED TO KWA DABEKA "D" TAXI RANK.
12.11	2206PC2206RK0	0050247 - KK HOSTEL TO WESTMEAD	
	TURN LEFT INTO RICHMOND ROA	CROMPTON STREET, TURN RIGHT INTO LAUT	SHT INTO 12TH STREET, JOIN DINKELMAN ROAD, TURN RIGHT INTO SHEPSTONE ROAD, TH STREET, TURN LEFT INTO GLENUGIE ROAD, TURN RIGHT INTO OLD MAIN ROAD, N GOODWOOD ROAD, TURN LEFT INTO MAHOGANY ROAD TO A DESIGNATED TAXI STOP
	ROAD, TURN RIG		O CROMPTON STREET, TURN RIGHT INTO LAUGHT STREET, TURN LEFT INTO IND ROAD, TURN RIGHT INTO TRAFFORD STREET JOIN HILLCLIMB ROAD, TO MONZA
	ROAD, TURN RIG ROAD, TURN RIG INTO CIRCUIT R	GHT INTO OLD MAIN ROAD, RICHMOND ROAD,	GHT INTO 3RD AVENUE JOIN DINKELMAN O CROMPTON STREET, TURN RIGHT INTO LAUGHT ROAD, TURN LEFT INTO GLENUGIE TURN RIGHT INTO ALEXANDER ROAD, TURN LEFT INTO MALCOM ROAD, TURN RIGHT SFT UNTO ALEXANDER ROAD TO A DESIGNATED TAXI STOP, AND RETURN ALONG THE

		transport Department: Transport Province of KwaZulu-Natal		GAZETTE LGKZNG35-2023-NOV REGION: ALL
1)	Application Num	iber: APP0166093	2)	Gazette Number: LGKZNG35-2023-NOV
3)	Applicant: ZE ZU ID NO. 54112453 Association: DC		4)	Applicant Address: P.O. BOX1958 STANGER 4450
5)	Existing Licence ID NO. NOT APP	• Holder: NOT APPLICABLE LICABLE	6)	Existing Licence Holder Address: NOT APPLICABLE
7)	Type of applicat	ion: NEW OPERATING LICENCE	8)	Operating Licence Number: NOTAVAILABLE
9)	Vehicle Type: M	INIBUS	10)	1 X 15 (SEATED) + 0 (STANDING)
11)	Region: ILEMBE			
12.1	2.1 2100JU2206LS10047557 - SHAKASKRAAL - TONGAAT BALLITO VIA SHAKASKRAAL TO TONGAAT FROM BALLITO BUSINESS PARK TAXI RANK (PICK UP PASSENGERS) JOIN R102 SHAKASKRAAL (PICKING UP AND DROPPING OFF) UMHLALI,SHAKAHEAD,COMPENSATION AND FRASERS AND DROPPING OFF IN TOWN CENTRE AT TONGAAT TAXI RANK AND RETURN ALONG SAME ROUTE TO FRASERS,SHAKASHEAD,COMPENSATION ,UMHLALI, SHAKASKRAAL AND FINALLY TO BALLITO BUSINESS PARK TAXI RANK.			N CENTRE AT TONGAAT TAXI RANK AND RETURN ALONG SAME
12.2	FROM BALLITO E OCEAN DRIVE, S TOWNSHIP, GLEI	SHEFFIELD DRIVE, MR474, N2 TO SHAKA'S HEAD, R102, UM	IHLALI VILLA	LIITO DRIVE, COMPENSATION BEACH ROAD, DOLPHIN CRESCENT, GE,R102 TO SHAKA KRAAL, NKOBONGO 2 TO STANGER TOWN CENTRE AND RETURN ALONG SAME ROUTE
12.3	FROM BALLITO E BALLITO DRIVE,			AN DRIVE, DOLPHIN CRESCENT, COMPENSATION BEACH ROAD, N HIGHWAY TO TONGAAT TOWN CENTRE FOR DROP OFF AND
12.4	FROM BALLITO E	1047561 - BALLITO TO DURBAN BUSINESS PARK TAXI RANK,PICK UP,ALONG M4 SOUTH, D BALLITO BUSINESS PARK.	ZIMBALI (PI	CK UP) TO DURBAN CITY CENTRE PICK UP AND RETURN ALONG
12.5	FROM BALLITO	2206LS2206LS00047563 - BALLITO TO EMPANGENI FROM BALLITO BUSINESS PARK TAXI RANK, M4 NORTH, DIRECT TO TAWA ROAD, R34, TO "A" TAXI RANK DROPPING OFF ONLY AND RETURN EMPTY TO BALLITO BUSINESS PARK.		
12.6	2206LS2206LS00	047564 - BALLITO TO DRIEFONTEIN		
		BUSINESS PARK TAXI RANK, PICK UP,SHAKASKRAAL TA) BALLITO BUSINESS PARK TAXI RANK.	XI RANK TO	DRIEFONTEIN (DROP OFF AND PICK UP) AND RETURN ALONG
12.7	FROM BALLITO E	047565 - BALLITO TO GLENDALE BUSINESS PARK,PICKING UP AND DROPPING OFF ALON SAME ROUTE TO BALLITO BUSINESS PARK PICKING UF		ASHEAD, UMHLALI, BHIDAKHONA PRIMARY, GLENDALE SAPS AND NG OFF ALONG THE ROAD.

		transport Department: Transport Province of KwaZulu-Natal		GAZETTE LGKZNG35-2023-NOV REGION: ALL
1)	Application Nun	nber: APP0166099	2)	Gazette Number: LGKZNG35-2023-NOV
3)	Applicant: MC M ID NO. 83103004 Association: DC		4)	Applicant Address: 1014 VELANI TOWNSHIP ETETE KWADUKUZA 4450
5)	Existing Licence ID NO. NOT APP	e Holder: NOT APPLICABLE PLICABLE	6)	Existing Licence Holder Address: NOT APPLICABLE
7)	Type of applicat	ion: NEW OPERATING LICENCE	8)	Operating Licence Number: NOTAVAILABLE
9)	Vehicle Type: M	INIBUS	10)	1 X 15 (SEATED) + 0 (STANDING)
11)	Region: ILEMBE			
12.1	BALLITO VIA SH FROM BALLITO I UMHLALI,SHAKA)047557 - SHAKASKRAAL - TONGAAT AKASKRAAL TO TONGAAT BUSINESS PARK TAXI RANK (PICK UP PASSENGERS) JOIN HEAD,COMPENSATION AND FRASERS AND DROPPING O SERS,SHAKASHEAD,COMPENSATION ,UMHLALI, SHAKASH	FF IN TOW	IN CENTRE AT TONGAAT TAXI RANK AND RETURN ALONG SAME
12.2	FROM BALLITO I OCEAN DRIVE, S TOWNSHIP, GLE	SHEFFIELD DRIVE, MR474, N2 TO SHAKA'S HEAD, R102, UMH	ILALI VILL	ALIITO DRIVE, COMPENSATION BEACH ROAD, DOLPHIN CRESCENT, AGE,R102 TO SHAKA KRAAL, NKOBONGO 2 TO STANGER TOWN CENTRE AND RETURN ALONG SAME ROUTE
12.3	FROM BALLITO I BALLITO DRIVE,			AN DRIVE, DOLPHIN CRESCENT, COMPENSATION BEACH ROAD, N HIGHWAY TO TONGAAT TOWN CENTRE FOR DROP OFF AND
12.4	FROM BALLITO I)047561 - BALLITO TO DURBAN BUSINESS PARK TAXI RANK,PICK UP,ALONG M4 SOUTH,Z D BALLITO BUSINESS PARK.	(IMBALI (PI	CK UP) TO DURBAN CITY CENTRE PICK UP AND RETURN ALONG
12.5			A ROAD,R3	4, TO "A" TAXI RANK DROPPING OFF ONLY AND RETURN EMPTY TO
12.6	2206LS2206LS00	0047564 - BALLITO TO DRIEFONTEIN		
		BUSINESS PARK TAXI RANK, PICK UP,SHAKASKRAAL TAX) BALLITO BUSINESS PARK TAXI RANK.	I RANK TO	DRIEFONTEIN (DROP OFF AND PICK UP) AND RETURN ALONG
12.7	FROM BALLITO	0047565 - BALLITO TO GLENDALE BUSINESS PARK,PICKING UP AND DROPPING OFF ALONG SAME ROUTE TO BALLITO BUSINESS PARK PICKING UP		ASHEAD, UMHLALI, BHIDAKHONA PRIMARY, GLENDALE SAPS AND NG OFF ALONG THE ROAD.

		transport Department: Transport Province of KwaZulu-Natal		GAZETTE LGKZNG35-2023-NOV REGION: ALL
1)	Application Nun	nber: APP0166101	2)	Gazette Number: LGKZNG35-2023-NOV
3)	Applicant: MC M ID NO. 83103004 Association: DC		4)	Applicant Address: 1014 VELANI TOWNSHIP ETETE KWADUKUZA 4450
5)	Existing Licence ID NO. NOT APP	e Holder: NOT APPLICABLE PLICABLE	6)	Existing Licence Holder Address: NOT APPLICABLE
7)	Type of applicat	tion: NEW OPERATING LICENCE	8)	Operating Licence Number: NOTAVAILABLE
9)	Vehicle Type: M	INIBUS	10)	1 X 15 (SEATED) + 0 (STANDING)
11)	Region: ILEMBE		,	
12.1	BALLITO VIA SH FROM BALLITO I UMHLALI,SHAKA	0047557 - SHAKASKRAAL - TONGAAT AKASKRAAL TO TONGAAT BUSINESS PARK TAXI RANK (PICK UP PASSENGERS) JOIN HEAD,COMPENSATION AND FRASERS AND DROPPING O SERS,SHAKASHEAD,COMPENSATION ,UMHLALI, SHAKASH	FF IN TOW	N CENTRE AT TONGAAT TAXI RANK AND RETURN ALONG SAME
12.2	FROM BALLITO I OCEAN DRIVE, S TOWNSHIP, GLEI	SHEFFIELD DRIVE, MR474, N2 TO SHAKA'S HEAD, R102, UMF	HLALI VILLA	LIITO DRIVE, COMPENSATION BEACH ROAD, DOLPHIN CRESCENT, IGE,R102 TO SHAKA KRAAL, NKOBONGO 2 TO STANGER TOWN CENTRE AND RETURN ALONG SAME ROUTE
12.3	FROM BALLITO I BALLITO DRIVE,	0047558 - BALLITO TO TONGAAT BUSINESS PARK, NORTH ALONG N2,MR474,SHEFFIELD D M4 SOUTH, ZIMBALI(PICK AND DROP) AND FINALLY ALON B THE SAME ROUTE.	RIVE, OCE IG WATSOI	AN DRIVE, DOLPHIN CRESCENT, COMPENSATION BEACH ROAD, N HIGHWAY TO TONGAAT TOWN CENTRE FOR DROP OFF AND
12.4	FROM BALLITO)047561 - BALLITO TO DURBAN BUSINESS PARK TAXI RANK,PICK UP,ALONG M4 SOUTH,Z O BALLITO BUSINESS PARK.	(IMBALI (PI	CK UP) TO DURBAN CITY CENTRE PICK UP AND RETURN ALONG
12.5	2206LS2206LS00047563 - BALLITO TO EMPANGENI FROM BALLITO BUSINESS PARK TAXI RANK, M4 NORTH, DIRECT TO TAWA ROAD, R34, TO "A" TAXI RANK DROPPING OFF ONLY AND RETURN EMPTY TO BALLITO BUSINESS PARK.			
12.6	2206LS2206LS00	0047564 - BALLITO TO DRIEFONTEIN		
		BUSINESS PARK TAXI RANK, PICK UP,SHAKASKRAAL TAX O BALLITO BUSINESS PARK TAXI RANK.	I RANK TO	DRIEFONTEIN (DROP OFF AND PICK UP) AND RETURN ALONG
12.7	FROM BALLITO	0047565 - BALLITO TO GLENDALE BUSINESS PARK,PICKING UP AND DROPPING OFF ALONG SAME ROUTE TO BALLITO BUSINESS PARK PICKING UP		ASHEAD, UMHLALI, BHIDAKHONA PRIMARY, GLENDALE SAPS AND NG OFF ALONG THE ROAD.

		transport Department: Transport Province of KwaZulu-Natal		GAZETTE LGKZNG35-2023-NOV REGION: ALL	
1)	Application Nur	nber: APP0166465	2)	Gazette Number: LGKZNG35-2023-NOV	
3)	Applicant: PT V ID NO. 6706090 Association: M/		4)	Applicant Address: PO BOX 3412 MANDENI 4490	
5)	Existing Licenc ID NO. NOT APP	e Holder: NOT APPLICABLE PLICABLE	6)	Existing Licence Holder Address: NOT APPLICABLE	
7)	Type of applica	tion: NEW OPERATING LICENCE	8)	Operating Licence Number: LGKZN0903000442	
9)	Vehicle Type: N	IINIBUS TAXI	10)	1 X 9-16 (SEATED) + 0 (STANDING)	
11)	Region: ILEMBE				
12.1	2206WA2206W9	00047517 - MANDINI TAXI RANK TO NONGOMA			
	BECOMING KIN	TAXI RANK USE THE OUTWARDS ROUTES AS STATED G DINIZULU HIGHWAY IN ULUNDI WHICH CHANGES BA(DMA STILL ALONG THE SAME ROUTE TURN LEFT INTO	CK TO R66 AF	TER PASSING ULUNDI,	
	REVERSE ROUT	ſE.			
12.2	FROM NONGON	IA TAXI RANK TURN RIGHT INTO R66 THEN PROCEED S	STRAIGHT TO	THE STARTING POINT USING THE SAME FORWARD ROUTE.	
	FROM MANDINI TAXI RANK EITHER DRIVE ALONG ROAD NO.P459 THEN JOIN ROAD NO.258 TOWARDS R102 NORTHWARDS OR DRIVE ALONG ROAD NO.P459 BECOMING WHITE STREET AT ISITHEBE AND PROCEED ALONG AS DETAILED ABOVE IN ROUTE 2 TOWARDS R102,AT EMPANGENI R102 BECOMES GRANTHAM HIGHWAY THEN TURN RIGHT TOWARDS FOURTH AVENUE CIRCLE THEN LEFT AND DRIVE ALONG TANNER ROAD THEN RIGHT INTO A DRIVE-WAY WHICH LEADS TO EMPANGENI TAXI RANK A AND FINALLY LEFT INTO A LONG DISTANCE TAXI RANK. REVERSE ROUTE. FROM EMPANGENI TAXI RANK JOIN TANNER ROAD THEN TURN LEFT AND DRIVE INTO FOURTH AVENUE CIRCLE AND PROCEED ALONG R102, USE THE SAME FORWARD ROUTE TO DRIVE BACK TO THE STARTING POINT.				
12.3	FROM MANDINI BLYTHEDALE B			TE 1 ABOVE THEN AT AN INTERSECTION OF R102 AND IN JOINING BALCOMB STREET THEN LEFT INTO STANGER TAXI	
12.4	FROM MANDINI TURN LEFT INT BLYTHEDALE B LEFT INTO M4, ROAD. PROCEE SMITH STREET	2206WA2206LS10047529 - MANDINI TAXI RANK TO DURBAN TAXI RANK FROM MANDINI TAXI RANK PROCEED ALONG AN OUTWARD ROAD FROM THE RANK THEN TURN RIGHT INTO ROAD NO.P459, DRIVE ALONG THEN TURN LEFT INTO ROAD NO.258 THEN PROCEED ONTO AN ON RAMP TO RIO2, TURN LEFT SOUTHWARDS ALONG R102.AT STANGER TURN LEFT INTO BLYTHEDALE BEACH DRIVE ALONG R74 AND THEN JOIN INTO N2 FREEWAY. PROCEED ALONG N2 FREEWAY AND TURN LEFT AT UMHLANGA INTO M41 LEFT INTO M4, THEN PROCEED TOWARDS THE CITY CENTRE ALONG M4 AND TURN RIGHT INTO M17W ARGYLE ROAD THEN LEFT INTO R102 UMGENI ROAD. PROCEED ALONG AND TURN RIGHT INTO LEOPOLD STREET THEN LEFT MARKET ROAD AND THEN JOIN WILLIAMS ROAD. TURN RIGHT INTO SMITH STREET THEN RIGHT INTO WARWICK AVENUE. RIGHT INTO ALICE STREET AND THEN LEFT INTO ALBERT STREET AND PARK ON THE RIGHT INTO THE TEACHER'S CENTRE TAXI RANK.			
	ALTERNATIVE ROUTE FROM MANDINI TAXI RANK PROCEED AS STATED ABOVE IN ROUTE 1.ALONG ROAD NO.258 TURN RIGHT INTO N2 FREEWAY DRIVE ALONG AND AT E.B. CLOETE JUNCTION TURN LEFT INTO N3 TOWARDS EAST THEN JOIN OLD DUTCH ROAD BECOMING ALICE STREET THEN RIGHT INTO MARKET ROAD PROCEED ALONG AND DROP OFF PASSENGERS AT BEREA STATION THEN PROCEED ALONG WILLIAMS ROAD AND TURN RIGHT INTO SMIT STREET AND PROCEED AS STATED ABOVE TO THE FINAL DESTINATION.				
	PROCEED STRA	R'S CENTRE TAXI RANK EITHER RIGHT INTO UMGENI R	NO THE OAAA	GHT INTO LEOPOLD STREET AND JOIN CANONGATE ROAD THEN FORWARD ROUTE AS STATED ABOVE OR DRIVE ALONG UMGENI	
12.5	FROM MANDINI	10047487 - MANDINI TAXI RANK TO MELMOTH TAXI RAN TAXI RANK USE THE OUTWARD ROUTES AS STATED II RIGHT INTO VICTORIA STREET AND THEN TURN LEFT II	N ROUTE 2 AE	30VE THEN ALONG R66/ R34 MELMOTH BECOMING PIET RETIEF H TAXI RANK.	
		H TAXI RANK TURN RIGHT INTO VICTORIA STREET AND O THE STARTING POINT USING THE SAME FORWARD F		PIET RETIEF STREET BECOMING R66 PROCEED ALONG	
12.6	FROM MANDINI	ZULU HIGHWAY IN ULUNDI TURN RIGHT INTO PRINCES		OVE THEN ALONG R66/ R34 BECOMING R66 WHICH CHANGES TREET THEN LEFT INTO ULUNDI TAXI RANK.	
			EET THEN LE	FT INTO KING DINIZULU HIGHWAY BECOMING R66 THEN DRIVE	

		transport Department: Transport Province of KwaZulu-Natal	L	GAZETTE gkzng35-2023-nov egion: All
12.7	2206WA22071T1	0047514 - MANDINI TO ESHOWE		
	ALSO CHANGES	TAXI RANK TURN LEFT INTO ROAD NO.P459 BECO I INTO ROAD NO.P265, PROCEED ALONG AND TUR IG R66, TURN LEFT INTO ROAD NO.P323 BECOMIN D AND INTO A ROAD WHICH LEADS TO ESHOWE T	N LEFT AND JOIN R102.TURN LEFT AND G JOHN ROSS HIGHWAY THEN RIGHT INT	
		OUTE: TAXI RANK TURN RIGHT INTO ROAD NO.459 TURN TURN LEFT INTO R102 THEN DRIVE ALONG AS ST/		L
	AND PROCEED	/: .OAD NO.258 AND TURN LEFT INTO N2 FREE WAY ALONG R66 THEN LEFT TURN INTO KANGELA ROA VE AND LEFT INTO OSBORNE ROAD THEN RIGHT I	AND LEFT TURN IN TO MANGOSUTHU	N
	BACKWARDS US	'E: TAXI RANK TURN LEFT INTO MAIN ROAD THEN RI SING THE SAME FORWARD ROUTE OR FROM JOHI BUTHELEZI DRIVE AND RIGHT INTO KANGELA ROA	ROSS HIGHWAY PROCEED INTO OSBOR	RNE ROAD, THEN RIGHT INTO
12.8	FROM MANDINI ALONG N2 FREE	00047516 - MANDINI TAXI RANK TO MTUBATUBA TA TAXI RANK USE THE OUTWARD ROUTES MENTION E WAY. DRIVE ALONG N2 AND AFTER PASSING KW T INTO RIVERVIEW ROAD AND THEN RIGHT INTO HE TAXI RANK.	ED IN ROUTE 2 ABOVE THEN ALONG ROA AMSANE TOWNSHIP TURN RIGHT INTO ROA	OAD NO.P237/ R618 PROCEED ALONG
	RETURN ROUTE FROM MTUBATU	JBA TAXI RANK DRIVE ALONG INKOSI MTUBATUBA	ROAD THE TURN LEFT INTO INYATHI ROA	AD AND THEN DRIVE BACKWARDS USING
12.9	FROM MANDINI	00047515 - UNIVERSITY PARK TO REKENS/ISITHEB TAXI RANK DRIVE ALONG AS DETAILED IN ROUTE THEN DRIVE ALONG ALL THE MAIN STREETS SUC	2 ABOVE THEN AT ISITHEBE TURN LEFT I	NTO BLUE STREET THEN GO ALONG
	RETURN ROUTE FROM AGREED SAME FORWARI	UPON PICK-UP POINTS IN ISITHEBE INDUSTRIAL A	REA DRIVE ALONG ALL MAIN STREETS B/	ACK TO THE STARTING POINT USING THE
12.10	FROM MANDINI	0047520 - MANDINI TAXI RANK TO EMPANGENI TAX TAXI RANK TO EMPANGENI TAXI RANK, TURN RIGI NGENI TAXI RANK DROP OFF AND PICK UP AT THE	IT FROM MANDINI ROBOT, TURN LEFT IN	TO R102 (N2), TURN RIGHT USING TANNER ME ROUTE
12.11	FROM MANDINI	0047527 - MANDINI TAXI RANK TO MKUZE TAXI RAI TAXI RANK MAKE USE OF OUTWARDS ROUTES AS TE 14 ABOVE AND ARRIVE AT MKUZE TAXI RANK.		N ALONG R102 PROCEED ALONG AS

		transport		GAZETTE
2		Transport		
	STORE STOR	Province of KwaZulu-Natal		REGION: ALL
1)	Application Nur	nber: APP0166347	2)	Gazette Number: LGKZNG35-2023-NOV
3)	Applicant: SM N ID NO. 7710085 Association: M/		4)	Applicant Address: P O BOX 3058 MANDINI KWA-ZULU NATAL 4490
5)	Existing Licenc ID NO. NOT APP	e Holder: NOT APPLICABLE PLICABLE	6)	Existing Licence Holder Address: NOT APPLICABLE
7)	Type of application	tion: NEW OPERATING LICENCE	8)	Operating Licence Number: NOTAVAILABLE
9)	Vehicle Type: M		10)	1 X 15 (SEATED) + 0 (STANDING)
11)	Region: ILEMBE			
12.1	FROM MANDEN LEFT TO P459 A NOTE: TO ALL R	ND THEN TURN RIGHT AND IMMEDIATE LEFT TO	MANDENI TAXI RAN	TIL REACHING KHENANA, AND RETURN ON THE UNNAMED ROAD, NK. NN, THERE IS PICKING AND SETTING DOWN OF PASSENGERS
12.2	FROM MANDEN CLINIC .PASS N NOTE: TO ALL R	YONI UNTIL REACHING VUTHA AND RETURN BAG	CK WITH P459 TO M	I ON AN UNNAMED ROAD, TURN RIGHT TO P459 PASS ISITHEBE ANDENI TAXI RANK. IN, THERE IS PICKING AND SETTING DOWN OF PASSENGERS
12.3	FROM MANDEN UNNAMED ROA NOTE: TO ALL R	D LEFT TO P458 LEFT TO P569 AND RETURN TO	MANDENI TAXI RAN	NAMED ROAD AND REACH INDIAN VILLAGE, RETURN TO K ON THE SAME ROUTE. N, THERE IS PICKING AND SETTING DOWN OF PASSENGERS UNTIL
12.4	FROM MANDEN RIVER AND RET NOTE: TO ALL R	URN TO UNNAMED STREET, TO YELLOW STREE	T RIGHT TO GREEN	ELLOW STREET RIGHT TO UNNAMED ROAD PASS UMSUNDUZI STREET, RIGHT TO P459 INTO MANDENI TAXI RANK. N, THERE IS PICKING AND SETTING DOWN OF PASSENGERS
12.5	FROM MANDEN RANK. NOTE: TO ALL R	OADS THAT HAVE BEEN MENTIONED ABOVE AR		HULELE STORE RIGHT TO P459 AND RIGHT TO MANDENI TAXI
12.6	196RCN8500T56 FROM MANDEN ROAD, RIGHT TO NOTE: TO ALL R	O MALANDELA ROAD INTO P459 AND TURN RIGH	IT TO MANDENI TAX	AFUNDA ROAD, LEFT TO NEMBE ROAD, RIGHT TO PHUMULA I RANK. IN, THERE IS PICKING AND SETTING DOWN OF PASSENGERS
12.7	FROM MANDEN ROAD LEFT TO LEFT TO ROAD NOTE: TO ALL R	ROAD R116, LEFT TO, GCUMASHE ROAD, RIGHT 92, RIGHT TO EKUTHULENI ROAD. LEFT TO MAS/	TO INTSHE ROAD, F	AFUNDA ROAD, LEFT TO NEMBE ROAD, LEFT TO MASAKHANE RIGHT TO MABHENGWANE ROAD, LEFT TO MASAKHANE ROAD, D P459 AND RIGHT TO MANDENI TAXI RANK N, THERE IS PICKING AND SETTING DOWN OF PASSENGERS UNTIL
12.8	FROM MANDEN SALVESH ROAD ROAD 61, LEFT NOTE: TO ALL R), LEFT TO UMVEMVE, RIGHT TO IMBILA ROAD , L TO PHUMULA ROAD AND RETURN ON THE SAME	EFT TO SIYAKHULA ROUTE TO MANDE	VAFUNDA STREET, LEFT TO BAMBANANI STREET, RIGHT TO . ROAD, RIGHT TO ROAD 67, RIGHT TO NDUMO ROAD, LEFT TO NI TAXI RANK. N, THERE IS PICKING AND SETTING DOWN OF PASSENGERS
12.9		0053101 - CHARTER SERVICE TAXI RANK TO POINT WITHIN PROVINCE OF KZN	ONLY. NO PICKING	UP OR SETTING DOWN OF PASSENGERS EN ROUTE.
12.10		10047523 - MANDINI TO STANGER		
	BLYTHEDALE B	TAXI RANK MAKE USE OF OUTWARD ROUTES A EACH IN STANGER TURN RIGHT INTO LINK STRE USING THE SAME ROUTE	S DETAILED IN ROU EET AND RIGHT AGA	TE 1 ABOVE THEN AT AN INTERSECTION OF R102 AND AIN JOINING BALCOMB STREET THEN LEFT INTO STANGER TAXI
12.11	FROM MANDINI	10047487 - MANDINI TAXI RANK TO MELMOTH TA TAXI RANK USE THE OUTWARD ROUTES AS STA RIGHT INTO VICTORIA STREET AND THEN TURN	ATED IN ROUTE 2 AE	30VE THEN ALONG R66/ R34 MELMOTH BECOMING PIET RETIEF H TAXI RANK.
		H TAXI RANK TURN RIGHT INTO VICTORIA STREE D THE STARTING POINT USING THE SAME FORW		PIET RETIEF STREET BECOMING R66 PROCEED ALONG
12.12	2206WA2202H11	10047518 - MANDINI TO EMPANGENI		
	NO.P459 BECOM BECOMES GRAI	ING WHITE STREET AT ISITHEBE AND PROCEED	D ALONG AS DETAIL FOURTH AVENUE C	NO.258 TOWARDS R102 NORTHWARDS OR DRIVE ALONG ROAD ED ABOVE IN ROUTE 2 TOWARDS R102,AT EMPANGENI R102 IRCLE THEN LEFT AND DRIVE ALONG TANNER ROAD THEN RIGHT INTO A LONG DISTANCE TAXI RANK.
	REVERSE ROUT	ſE.		
		ENI TAXI RANK JOIN TANNER ROAD THEN TURN WARD ROUTE TO DRIVE BACK TO THE STARTING		ITO FOURTH AVENUE CIRCLE AND PROCEED ALONG R102, USE

				~
1 min		transport		GAZETTE
SA		Department: Transport		LGKZNG35-2023-NOV
	Statistics Statis	Province of KwaZulu-Natal	l	REGION: ALL
12.13	FROM MANDINI TURN LEFT INTO BLYTHEDALE BE LEFT INTO M4, ROAD. PROCEEL SMITH STREET	D ROAD NO.258 THEN PROCEED ONTO EACH DRIVE ALONG R74 AND THEN JO THEN PROCEED TOWARDS THE CITY (D ALONG AND TURN RIGHT INTO LEOF	WARD ROAD FROM THE RANK THEN TURN RIGH AN ON RAMP TO R102, TURN LEFT SOUTHWAR IN INTO N2 FREEWAY. PROCEED ALONG N2 FRI	XDS ALONG R102.AT STÄNGER TURN LEFT INTO EEWAY AND TURN LEFT AT UMHLANGA INTO M41 W ARGYLE ROAD THEN LEFT INTO R102 UMGENI HEN JOIN WILLIAMS ROAD. TURN RIGHT INTO
	CLOETE JUNCTI PROCEED ALON	TAXI RANK PROCEED AS STATED ABO ION TURN LEFT INTO N3 TOWARDS EA	ST THEN JOIN OLD DUTCH ROAD BECOMING AL EREA STATION THEN PROCEED ALONG WILLIAM	HT INTO N2 FREEWAY DRIVE ALONG AND AT E.B. LICE STREET THEN RIGHT INTO MARKET ROAD NS ROAD AND TURN RIGHT INTO SMIT STREET
	PROCEED STRA	R'S CENTRE TAXI RANK EITHER RIGHT	ACKWARDS USING THE SAME FORWARD ROUT	D STREET AND JOIN CANONGATE ROAD THEN TE AS STATED ABOVE OR DRIVE ALONG UMGENI
12.14	FROM MANDINI ALONG N2 FREE	E WAY. DRIVE ALONG N2 AND AFTER P T INTO RIVERVIEW ROAD AND THEN F	JBATUBA TAXI RANK ES MENTIONED IN ROUTE 2 ABOVE THEN ALON ASSING KWAMSANE TOWNSHIP TURN RIGHT IN RIGHT INTO INYATHI ROAD RIGHT AGAIN INTO IN	TO ROAD NO.P237/ R618 PROCEED ALONG
	RETURN ROUTE FROM MTUBATU THE SAME FORV	JBA TAXI RANK DRIVE ALONG INKOSI M	ITUBATUBA ROAD THE TURN LEFT INTO INYATI	HI ROAD AND THEN DRIVE BACKWARDS USING
12.15	2206WA2206W90	00047517 - MANDINI TAXI RANK TO NOI	NGOMA	
	BECOMING KING	G DINIZULU HIGHWAY IN ULUNDI WHIC	TES AS STATED IN ROUTE 2 ABOVE THEN ALON H CHANGES BACK TO R66 AFTER PASSING ULU URN LEFT INTO NONGOMA TAXI RANK.	
	REVERSE ROUT	ſE.		
			HEN PROCEED STRAIGHT TO THE STARTING PO	DINT USING THE SAME FORWARD ROUTE.
12.16	FROM MANDINI ALSO CHANGES PROCEED ALON	S INTO ROAD NO.P265, PROCEED ALON	.P459 BECOMING WHITE STREET AT ISITHEBE V IG AND TURN LEFT AND JOIN R102.TURN LEFT / 23 BECOMING JOHN ROSS HIGHWAY THEN RIGH ESHOWE TAXI RANK.	AND
		TAXI RANK TURN RIGHT INTO ROAD N	0.459 TURN LEFT INTO ROAD NO. 258 PROCEED ONG AS STATED ABOVE TO THE FINAL DESTIN	
	AND PROCEED	OAD NO.258 AND TURN LEFT INTO N2 ALONG R66 THEN LEFT TURN INTO KA	FREE WAY THEN LEFT INTO R66 ESHOWE DIRE NGELA ROAD AND LEFT TURN IN TO MANGOSU IEN RIGHT INTO A ROAD WHICH LEADS TO ESH	THU
	BACKWARDS US	TAXI RANK TURN LEFT INTO MAIN ROASING THE SAME FORWARD ROUTE OR	AD THEN RIGHT INTO JOHN ROSS HIGHWAY BE FROM JOHN ROSS HIGHWAY PROCEED INTO C NGELA ROAD THEN RIGHT INTO R66 AND DRIVI	SBORNE ROAD, THEN RIGHT INTO
12.17	FROM MANDINI	0047527 - MANDINI TAXI RANK TO MKU TAXI RANK MAKE USE OF OUTWARDS TE 14 ABOVE AND ARRIVE AT MKUZE ⁻	ROUTES AS DETAILED IN ROUTES 8 & 9 ABOVE	E, THEN ALONG R102 PROCEED ALONG AS
12.18	FROM MANDINI		IDI TAXI RANK ES AS STATED IN ROUTE 2 ABOVE THEN ALONG T INTO PRINCESS MAGOGO STREET THEN LEFT	
			S MAGOGO STREET THEN LEFT INTO KING DINI	IZULU HIGHWAY BECOMING R66 THEN DRIVE
12.19	FROM MANDINI			EFT INTO R102 (N2), TURN RIGHT USING TANNER HE SAME ROUTE
12.20	FROM MANDINI	TAXI RANK DRIVE ALONG AS DETAILEI THEN DRIVE ALONG ALL THE MAIN ST	NS/ISITHEBE, SUNDUMBILI TO ISITHEBE INDUS D IN ROUTE 2 ABOVE THEN AT ISITHEBE TURN I TREETS SUCH AS YELLOW STREET , BROWN ST	LEFT INTO BLUE STREET THEN GO ALONG
	RETURN ROUTE FROM AGREED SAME FORWARI	UPON PICK-UP POINTS IN ISITHEBE IN	DUSTRIAL AREA DRIVE ALONG ALL MAIN STREE	ETS BACK TO THE STARTING POINT USING THE
12.21	KZNNRCBC601N	S110596 - MANDENI TO REDHILL		
	ROAD, LEFT TO NOTE: TO ALL R	IMVUBU ROAD, RIGHT TO ROAD 55, LE	NKONJANE ROAD, RIGHT TO MAFUNDA ROAD, L FFT TO NEMBE ROAD, INTO P459, RIGHT TO MAN ABOVE ARE LOCAL OPERATION, THERE IS PICK	NDENI TAXI RANK.





LGKZNG35-2023-NOV

REGION: ALL

12.22 SUNDUMBILI TO ISITHEBE INDUSTRIAL AREA - NULL, EXISTING AUTHORITY IN THE CURRENT ROUTE NETWORK ROUTE 10 UNIVERSITY PARK TO REKENS/ ISITHEBE, SUNDUMBILI TO ISITHEBE INDUSTRIAL AREA.FROM MANDINI TAXI RANK DRIVE ALONG AS DETAILED IN ROUTE 2 ABOVE THEN AT ISITHEBE TURN LEFT INTO BLUE STREET THEN GO ALONG GREEN STREET THEN DRIVE ALONG ALL THE MAIN STREETS SUCH AS VELLOW STREET, BROWN STREET, ORANGE STREET AND RED STREET REVERSE ROUTE.FROM AGREED UPON PICK-UP POINTS IN ISITHEBE INDUSTRIAL AREA DRIVE ALONG ALL MAIN STREETS BACK TO THE STARTING POINT USING THE SAME FORWARD ROUTE.

9		transport Department: Transport		GAZETTE LGKZNG35-2023-NOV	
4	AND AND AND	Province of KwaZulu-Natal		REGION: ALL	
)	Application Nur	nber: APP0166334	2)	Gazette Number: LGKZNG35-2023-NOV	
)	Applicant: AS S ID NO. 70031860 Association: MA		4) D.A	Applicant Address: 37 PATRYS ROAD MANDENI 4490	
)	Existing Licence ID NO. NOT APP	e Holder: NOT APPLICABLE PLICABLE	6)	Existing Licence Holder Address: NOT APPLICABLE	
)	Type of applicat	tion: NEW OPERATING LICENCE	8)	Operating Licence Number: NOTAVAILABLE	
)	Vehicle Type: M		10)	1 X 15 (SEATED) + 0 (STANDING)	
1)	Region: ILEMBE				
2.1	FROM MANDEN LEFT TO P459 A NOTE: TO ALL R	ND THEN TURN RIGHT AND IMMEDIATE LEFT	TO MANDENI TAXI RAN	IL REACHING KHENANA, AND RETURN ON THE UNNAMED F IK. N, THERE IS PICKING AND SETTING DOWN OF PASSENGER	
2.2	FROM MANDEN CLINIC .PASS N NOTE: TO ALL R	YONI UNTIL REACHING VUTHA AND RETURN B	BACK WITH P459 TO MA	ON AN UNNAMED ROAD, TURN RIGHT TO P459 PASS ISITH NDENI TAXI RANK. N, THERE IS PICKING AND SETTING DOWN OF PASSENGER	
2.3	FROM MANDEN UNNAMED ROAI NOTE: TO ALL R	D LEFT TO P458 LEFT TO P569 AND RETURN T	O MANDENI TAXI RANI	INAMED ROAD AND REACH INDIAN VILLAGE, RETURN TO < ON THE SAME ROUTE. N, THERE IS PICKING AND SETTING DOWN OF PASSENGER	S UN
2.4	196RCN8500T540 - MANDINI TO PMB/MSUNDUZI FROM MANDENI TAXI RANK LEFT TO P459, LEFT TO BROXWN STREET, RIGHT TO YELLOW STREET RIGHT TO UNNAMED ROAD PASS UMSUNDUZI RIVER AND RETURN TO UNNAMED STREET, TO YELLOW STREET RIGHT TO GREEN STREET, RIGHT TO P459 INTO MANDENI TAXI RANK. NOTE: TO ALL ROADS THAT HAVE BEEN MENTIONED ABOVE ARE LOCAL OPERATION, THERE IS PICKING AND SETTING DOWN OF PASSENGERS UNTIT REACHING MANDENI TAXI RANK.				
2.5	196RCN8500T548 - MANDINI TO MASOMONCO FROM MANDENI TAXI RANK LEFT TO P459, LEFT TO MASOMONCO ROAD, PASS ZITHULELE STORE RIGHT TO P459 AND RIGHT TO MANDENI TAXI RANK. NOTE: TO ALL ROADS THAT HAVE BEEN MENTIONED ABOVE ARE LOCAL OPERATION, THERE IS PICKING AND SETTING DOWN OF PASSENGERS				
2.6	UNTIL REACHING MANDENI TAXI RANK. 196RCN8500T564 - MANDINI TO WHITE CITY FROM MANDENI TAXI RANK LEFT TO P459 LEFT TO LNKONJANE ROAD, RIGHT TO MAFUNDA ROAD, LEFT TO NEMBE ROAD, RIGHT TO PHUMULA ROAD, RIGHT TO MALANDELA ROAD INTO P459 AND TURN RIGHT TO MANDENI TAXI RANK. NOTE: TO ALL ROADS THAT HAVE BEEN MENTIONED ABOVE ARE LOCAL OPERATION, THERE IS PICKING AND SETTING DOWN OF PASSENGERS UNTIL REACHING MANDENITAXI RANK.				
2.7	FROM MANDEN ROAD LEFT TO LEFT TO ROAD NOTE: TO ALL R	ROAD R116, LEFT TO, GCUMASHE ROAD, RIGH 92, RIGHT TO EKUTHULENI ROAD. LEFT TO MA	HT TO INTSHE ROAD, F	AFUNDA ROAD, LEFT TO NEMBE ROAD, LEFT TO MASAKHAN RIGHT TO MABHENGWANE ROAD, LEFT TO MASAKHANE RO D P459 AND RIGHT TO MANDENI TAXI RANK N, THERE IS PICKING AND SETTING DOWN OF PASSENGER	AD,
2.8	196RCN8500T596 - MANDENI TAXI RAIN. 196RCN8500T596 - MANDINI TO IRELAND STREET FROM MANDENI TAXI RANK LEFT TO P459 LEFT TO NKONJANE STREET, RIGHT TO MAFUNDA STREET, LEFT TO BAMBANANI STREET, RIGHT TO SALVESH ROAD, LEFT TO UMVEMVE, RIGHT TO IMBILA ROAD, LEFT TO SIYAKHULA ROAD, RIGHT TO ROAD 67, RIGHT TO NDUMO ROAD, LEFT TO ROAD 61, LEFT TO PHUMULA ROAD AND RETURN ON THE SAME ROUTE TO MANDENI TAXI RANK. NOTE: TO ALL ROADS THAT HAVE BEEN MENTIONED ABOVE ARE LOCAL OPERATION, THERE IS PICKING AND SETTING DOWN OF PASSENGERS UNTIL REACHING MANDENI TAXI RANK.				
2.9		0053101 - CHARTER SERVICE TAXI RANK TO POINT WITHIN PROVINCE OF K	ZN ONLY. NO PICKING	UP OR SETTING DOWN OF PASSENGERS EN ROUTE.	
2.10	2206WA1205GJ1 FROM MANDINI	10047523 - MANDINI TO STANGER TAXI RANK MAKE USE OF OUTWARD ROUTES	AS DETAILED IN ROU	TE 1 ABOVE THEN AT AN INTERSECTION OF R102 AND	ταγι
2.11	RANK. RETURN 2206WA2100DX FROM MANDINI	USING THE SAME ROUTE 10047487 - MANDINI TAXI RANK TO MELMOTH ' TAXI RANK USE THE OUTWARD ROUTES AS S	TAXI RANK STATED IN ROUTE 2 AB	OVE THEN ALONG R66/ R34 MELMOTH BECOMING PIET RE	
	FROM MELMOT	RIGHT INTO VICTORIA STREET AND THEN TUR H TAXI RANK TURN RIGHT INTO VICTORIA STF) THE STARTING POINT USING THE SAME FOF	REET AND LEFT INTO P	H TAXI RANK. IET RETIEF STREET BECOMING R66 PROCEED ALONG	
2.12	2206WA2202H11	0047518 - MANDINI TO EMPANGENI			
	NO.P459 BECOM BECOMES GRAM	ING WHITE STREET AT ISITHEBE AND PROCE	EED ALONG AS DETAIL DS FOURTH AVENUE C	NO.258 TOWARDS R102 NORTHWARDS OR DRIVE ALONG R ED ABOVE IN ROUTE 2 TOWARDS R102,AT EMPANGENI R10 IRCLE THEN LEFT AND DRIVE ALONG TANNER ROAD THEN INTO A LONG DISTANCE TAXI RANK.)2
	REVERSE ROUT				
	FROM EMPANG	ENI TAXI RANK JOIN TANNER ROAD THEN THE		TO FOURTH AVENUE CIRCLE AND PROCEED ALONG R102,	USE

-	\ @? 4					
	transport transport	GAZETTE				
Sh	Department:	LGKZNG35-2023-NOV				
4	Transport Province of KwaZulu-Na	atal REGION: ALL				
12.13	2206WA2206LS10047529 - MANDINI TAXI RANK TO E	ΠΙ ΙΡΒΑΝ ΤΑΧΙ ΡΑΝΚ				
12.13	FROM MANDINI TAXI RANK PROCEED ALONG AN O TURN LEFT INTO ROAD NO.258 THEN PROCEED ON BLYTHEDALE BEACH DRIVE ALONG R74 AND THEN LEFT INTO M4, THEN PROCEED TOWARDS THE CI ROAD. PROCEED ALONG AND TURN RIGHT INTO LI	DUTWARD ROAD FROM THE RANK THEN TURN RIGHT INTO ROAD NO.P459, DRIVE ALONG THEN NTO AN ON RAMP TO R102, TURN LEFT SOUTHWARDS ALONG R102.AT STANGER TURN LEFT INTO JOIN INTO N2 FREEWAY. PROCEED ALONG N2 FREEWAY AND TURN LEFT AT UMHLANGA INTO M41 TY CENTRE ALONG M4 AND TURN RIGHT INTO M17W ARGYLE ROAD THEN LEFT INTO R102 UMGENI EOPOLD STREET THEN LEFT MARKET ROAD AND THEN JOIN WILLIAMS ROAD. TURN RIGHT INTO IUE. RIGHT INTO ALICE STREET AND THEN LEFT INTO ALBERT STREET AND PARK ON THE RIGHT				
	CLOETE JUNCTION TURN LEFT INTO N3 TOWARDS	ABOVE IN ROUTE 1.ALONG ROAD NO.258 TURN RIGHT INTO N2 FREEWAY DRIVE ALONG AND AT E.B. 5 EAST THEN JOIN OLD DUTCH ROAD BECOMING ALICE STREET THEN RIGHT INTO MARKET ROAD AT BEREA STATION THEN PROCEED ALONG WILLIAMS ROAD AND TURN RIGHT INTO SMIT STREET DESTINATION.				
	PROCEED STRAIGHT INTO N3 FREEWAY AND DRIV ROAD THEN PROCEED AS STATED IN THE FORWAR					
12.14	ALONG N2 FREE WAY. DRIVE ALONG N2 AND AFTE	MTUBATUBA TAXI RANK JUTES MENTIONED IN ROUTE 2 ABOVE THEN ALONG ROAD NO. 258 TURN LEFT AND PROCEED RPASSING KWAMSANE TOWNSHIP TURN RIGHT INTO ROAD NO.P237/ R618 PROCEED ALONG EN RIGHT INTO INYATHI ROAD RIGHT AGAIN INTO INKOSI MTUBATUBA ROAD THEN PROCEED				
	RETURN ROUTE FROM MTUBATUBA TAXI RANK DRIVE ALONG INKO THE SAME FORWARD ROUTE.	DSI MTUBATUBA ROAD THE TURN LEFT INTO INYATHI ROAD AND THEN DRIVE BACKWARDS USING				
12.15	2206WA2206W900047517 - MANDINI TAXI RANK TO	NONGOMA				
		ROUTES AS STATED IN ROUTE 2 ABOVE THEN ALONG R66 /HICH CHANGES BACK TO R66 AFTER PASSING ULUNDI, FE TURN LEFT INTO NONGOMA TAXI RANK.				
	REVERSE ROUTE.					
	FROM NONGOMA TAXI RANK TURN RIGHT INTO R6	36 THEN PROCEED STRAIGHT TO THE STARTING POINT USING THE SAME FORWARD ROUTE.				
12.16	2206WA22071T10047514 - MANDINI TO ESHOWE					
	FROM MANDINI TAXI RANK TURN LEFT INTO ROAD NO.P459 BECOMING WHITE STREET AT ISITHEBE WHICH ALSO CHANGES INTO ROAD NO.P265, PROCEED ALONG AND TURN LEFT AND JOIN R102.TURN LEFT AND PROCEED ALONG R66, TURN LEFT INTO ROAD NO.P232 BECOMING JOHN ROSS HIGHWAY THEN RIGHT INTO OSBORNE ROAD AND INTO A ROAD WHICH LEADS TO ESHOWE TAXI RANK.					
	ALTERNATIVE ROUTE: FROM MANDINI TAXI RANK TURN RIGHT INTO ROAD NO.459 TURN LEFT INTO ROAD NO. 258 PROCEED STRAIGHT AND TURN LEFT INTO R102 THEN DRIVE ALONG AS STATED ABOVE TO THE FINAL DESTINATION.					
	AND PROCEED ALONG R66 THEN LEFT TURN INTO	N2 FREE WAY THEN LEFT INTO R66 ESHOWE DIRECTION O KANGELA ROAD AND LEFT TURN IN TO MANGOSUTHU D THEN RIGHT INTO A ROAD WHICH LEADS TO ESHOWE				
	BACKWARDS USING THE SAME FORWARD ROUTE	ROAD THEN RIGHT INTO JOHN ROSS HIGHWAY BECOMING ROAD NO.P323 AND THEN DRIVE OR FROM JOHN ROSS HIGHWAY PROCEED INTO OSBORNE ROAD, THEN RIGHT INTO) KANGELA ROAD THEN RIGHT INTO R66 AND DRIVE BACKWARDS USING THE SAME FORWARD				
12.17	2206WA22074410047527 - MANDINI TAXI RANK TO M FROM MANDINI TAXI RANK MAKE USE OF OUTWAR STATED IN ROUTE 14 ABOVE AND ARRIVE AT MKU	RDS ROUTES AS DETAILED IN ROUTES 8 & 9 ABOVE, THEN ALONG R102 PROCEED ALONG AS				
12.18		JLUNDI TAXI RANK JUTES AS STATED IN ROUTE 2 ABOVE THEN ALONG R66/ R34 BECOMING R66 WHICH CHANGES IGHT INTO PRINCESS MAGOGO STREET THEN LEFT INTO ULUNDI TAXI RANK.				
	BACKWARDS ALONG THE SAME FORWARD ROUTE					
12.19	ROAD TO EMPANGENI TAXI RANK DROP OFF AND I	ANK, TURN RIGHT FROM MANDINI ROBOT, TURN LEFT INTO R102 (N2), TURN RIGHT USING TANNER PICK UP AT THE RANK, BACK TO MANDINI USING THE SAME ROUTE				
12.20	FROM MANDINI TAXI RANK DRIVE ALONG AS DETA GREEN STREET THEN DRIVE ALONG ALL THE MAIN	EKENS/ISITHEBE, SUNDUMBILI TO ISITHEBE INDUSTRIAL AREA NLED IN ROUTE 2 ABOVE THEN AT ISITHEBE TURN LEFT INTO BLUE STREET THEN GO ALONG N STREETS SUCH AS YELLOW STREET , BROWN STREET, ORANGE STREET AND RED STREET.				
	SAME FORWARD ROUTE.	E INDUSTRIAL AREA DRIVE ALONG ALL MAIN STREETS BACK TO THE STARTING POINT USING THE				
12.21	KZNNRCBC601NS110596 - MANDENI TO REDHILL					
	ROAD, LEFT TO IMVUBU ROAD, RIGHT TO ROAD 55	TO NKONJANE ROAD, RIGHT TO MAFUNDA ROAD, LEFT TO BAMBANANI ROAD, LEFT TO INSIMBA 5, LEFT TO NEMBE ROAD, INTO P459, RIGHT TO MANDENI TAXI RANK. ED ABOVE ARE LOCAL OPERATION, THERE IS PICKING AND SETTING DOWN OF PASSENGERS				



GAZETTE

LGKZNG35-2023-NOV

REGION: ALL

12.22 SUNDUMBILI TO ISITHEBE INDUSTRIAL AREA - NULL, EXISTING AUTHORITY IN THE CURRENT ROUTE NETWORK ROUTE 10 UNIVERSITY PARK TO REKENS/ ISITHEBE, SUNDUMBILI TO ISITHEBE INDUSTRIAL AREA.FROM MANDINI TAXI RANK DRIVE ALONG AS DETAILED IN ROUTE 2 ABOVE THEN AT ISITHEBE TURN LEFT INTO BLUE STREET THEN GO ALONG GREEN STREET THEN DRIVE ALONG ALL THE MAIN STREETS SUCH AS VELLOW STREET, BROWN STREET, ORANGE STREET AND RED STREET REVERSE ROUTE.FROM AGREED UPON PICK-UP POINTS IN ISITHEBE INDUSTRIAL AREA DRIVE ALONG ALL MAIN STREETS BACK TO THE STARTING POINT USING THE SAME FORWARD ROUTE.

Sec.		transport		GAZETTE
4	ALL	Transport Province of KwaZulu-Natal		REGION: ALL
1)	Application Nur	nber: APP0166310	2)	Gazette Number: LGKZNG35-2023-NOV
3)	Applicant: SA M ID NO. 65062755 Association: ST		4)	Applicant Address: PO BOX 4555 KWADUKUZA 4450
5)	Existing Licence ID NO. NOT APP	e Holder: NOT APPLICABLE PLICABLE	6)	Existing Licence Holder Address: NOT APPLICABLE
7)		ion: NEW OPERATING LICENCE	8)	Operating Licence Number: NOTAVAILABLE
9) 11)	Vehicle Type: M Region: ILEMBE		10)	1 X 15 (SEATED) + 0 (STANDING)
12.1	22027Q2201EM1 FROM STANGEF GLEDOWMILL R PASS MTUNZINI PROCEED AND	0191823 - STANGER TO MANGUZI TAXI RANK AT THE CORNER OF CATO STREET OAD, TURN LEFT INTO R102 PASSING MANDINI , PASS EMPANGENI USING R102 JOIN N2 TO MT URN RIGHT INTO P55/2 PROCEED TO OPHONI	, GINGINDLOVU AND TUBATUBA PASS HLL DWENI AND DROP O	REET, TURN LEFT INTO BALCOMB STREET, TURN RIGHT INTO I TURN LEFT INTO R66, TURN RIGHT INTO R102 TO MTHUNZINI, JHLUWE, PASS MKHUZE, TURN RIGHT INTO P522/1 PASS JOZINI FF PASSENGERS PROCEED AND JOIN R22, PROCEED UNTIL ASSENGERS AND BACK TO STANGER TAXI RANK)
12.2	FROM STANGEF ROAD, TURN RI SHAKASKRAAL SIZANI SCHOOL PROCEED AND PICK UP PASSE CALTEX GARAG TO STANGER TA PASS UMHLALI	3HT INTO R102 PASS NTSHAWINI, MELLVILLE, C RAILWAY STATION (PICK AND DROP) PROCEE PASS SHELL GARAGE, PASS SALT ROCK HOT TURN RIGHT INTO COMPENSATION BEACH BOL NGERS), RETURN USING COMPENSATION BEAC E PROCEED TO A TRAFFIC CIRCLE AND TURN I VXI RANK USING BALLITO DRIVE TURN LEFT TO	GROUTVILLE START I D AND TURN LEFT IN EL, JOIN DOLPHIN CÌ JLEVARD ROAD PRO CH ROAD, TURN LEF LEFT INTO BALLITO E JOIN N2 PROCEED TION JOIN ALBERT LÌ	RN LEFT INTO BALCOMB STREET, TURN RIGHT INTO GLEDOWMILL PICKING UP AND DROPPING OFF AT ETETE PROCEED TO ITO SALT ROCK ROAD CROSS N2 FREEWAY PROCEED PASS RESCENT ROAD, JOIN OCEAN DRIVE, JOIN DOLPHIN CRESCENT CEED AND TURN INTO TAXI STOP NEXT TO SPAR (DROP OFF AND CEED AND TURN INTO TAXI STOP NEXT TO SPAR (DROP OFF AND SUSINESS PARK (DROP OFF AND PICK UP PASSENGERS) RETURN TURN LEFT TO JOIN SALT ROCK ROAD, TURN RIGHT TO JOIN R102 JTHULI STREET, TURN RIGHT INTO BALCOMB STREET AND TURN
12.3	22027Q22068T10	0191820 - STANGER TO PIETERMARITZBURG.		
	STREET, TURN AND PROCEED LEFT TO BHAME	RIGHT INTO MAHTMA GHANDI STREET WHICH E WITH R74 PROCEED AND TURN LEFT INTO R33	BECOMES ALBERT LU PROCEED PASSING ALA ROAD BECOMIN	ET, TURN RIGHT INTO BALCOMB STREET, TURN LEFT INTO CATO JTHULI STREET, JOIN R74, PASS MAPHUMULO, PASS KRANSKOP SEVEN OAK, PASS NEW HANOVER PROCEED WITH R33 AND TURN IG CHURCH STREET TURN LEFT TO PIETERMARITZBURG TAXI SAME ROUTE).
12.4	22027Q2206W10	0191815 - STANGER TO DARNALL		
	GLEDOWMILL R	OAD, TURN LEFT INTO R102 TURN LEFT INTO D	159 CROSS RAILWAY	REET, TURN LEFT INTO BALCOMB STREET, TURN RIGHT INTO Y BRIDGE (PICK AND DROP PASSENGERS) PROCEED AND TURN PASSENGERS AT THE CORNER OF NALLAH AND SAMARDEE ROAD
12.5	22027Q2209QU1	0191818 - STANGER TO MANDENI.		
	ROAD, TURN LE PROCEED AND	FT TO JOIN R102 PROCEED PASSING NEWGEU	DELAND, DARNAL, Z EFT AT THE SET OF	RN LEFT INTO BALCOMB STREET, TURN RIGHT INTO GLEDOWMILL INKWAZI, FORT PEARSON TUGELA, TURN LEFT TO JOIN D258 ROBOTS, PROCEED AND TURN LEFT INTO MANDENI TAXI RANK, NG THE SAME ROUTE.
12.6	22027Q220HJ00	197122 - STANGER TO BALLITO BAY.		
	FROM STANGER TAXI RANK AT THE CORNER OF CATO AND BALCOMB STREET, TURN LEFT INTO BALCOMB STREET, TURN RIGHT INTO GLEDOWMILL ROAD, TURN RIGHT INTO R102 PASS NTSHAWINI, MELLVILLE, GROUTVILLE START PICKING UP AND DROPPING OFF AT ETETE PROCEED TO SHAKASKRAAL RAILWAY STATION (PICK AND DROP) PROCEED AND TURN LEFT INTO SALT ROCK ROAD CROSS N2 FREEWAY PROCEED PASS SIZANI SCHOOL, PASS SHELL GRAGE, PASS SALT ROCK HOTEL, JOIN DOLPHIN CRESCENT ROAD, JOIN OCEAN DRIVE, JOIN DOLPHIN CRESCENT PROCEED AND TURN RIGHT INTO COMPENSATION BEACH BOULEVARD ROAD PROCEED AND TURN INTO TAXI STOP NEXT TO SPAR (DROP OFF AND PICK UP PASSENGERS), RETURN USING COMPENSATION BEACH ROAD, TURN LEFT TO JOIN HAWKINS ROAD, LEFT INTO BALLITO DRIVE PASS CALTEX GARAGE PROCEED TO A TRAFFIC CIRCLE AND TURN LEFT INTO BALLITO BUSINESS PARK (DROP OFF AND PICK UP PASSENGERS) RETURN TO STANGER TAXI RANK USING BALLITO DRIVE TURN LEFT TO JOIN ALBERT TO JOIN SALT ROCK ROAD, TURN RIGHT TO JOIN R102 PASS UMHLALI POLICE STATION, PASS STANGER POLICE STATION JOIN ALBERT LUTHULI STREET, TURN RIGHT INTO BALCOMB STREET AND TURN LEFT INTO STANGER TAXI RANK (DROP OFF AND PICK UP PASSENGERS).			
12.7	FROM STANGER STATION JOIN F	IS112332 - STANGER TO NTSHAWINI R TAXI RANK TURN RIGHT TO BALCOMB STREE" 102 TURN RIGHT AT GLEDOW CROSSING AND ERS AND RETURN TO STANGER TAXI RANK ON	TURN RIGHT INTO N	HIEF ALBERT STREET PROCEED STANGER PASSING POLICE TSHAWINI AREA THEN LEFT AT MAGANGA COTTAGE TO DROP AND
12.8	FROM STANGER			2, TURN LEFT BEFORE PASSING GROUTVILLE HIGH SCHOOL THEN GERS AND RETURN TO STANGER TAXI RANK ON THE SAME
12.9	FROM STANGER MILL ROAD PAS	SING GLEDOW SUGAR MILL DROP OFF PASSEN	GERS TO GLEDOW	LEDOW MILL ROAD CROSS R102 THEN PROCEED ALONG GLEDOW MINI MARKET AND DROP OFF AND PICK UP PASSENGERS ERS AND RETURN TO STANGER TAXI RANK IN THE SAME ROUTE.
12.10	FROM STANGER			OOW MILL ROAD TURN LEFT INTO R102 TURN RIGHT INTO R74 RETURN TO STANGER TAXI RANK ON THE SAMEROUTE.
12.11	FROM STANGER	IS112456 - STANGER TO NEWGEELERLAND R TAXI RANK LEFT BALCOMB STREET, TURN RIG ND DROP OFF AND PICK UP PASSENGERS AND		L ROAD TURN RIGHT TO R102 TURN RIGHT INTO NEW ER TYAXI RANK ON THE SAME ROUTE.

		transport Department: Transport Province of KwaZulu-Natal	GAZETTE LGKZNG35-2023-NOV REGION: ALL
12.12	FROM STANGER MAHATMA GANE	S112487 - STANGER TO SHAKAVILLE TAXI RANK TURN LEFT TO BALCOMB STRE I ROAD TURN RIGHT INTO CATO STREET A E STREET LEFT TO SCHOOL STREET LEFT	EET TURN LEFT INTO GLEDOW MILL RAOD TURN RIGHT INTO KING SHAKA, TURN LEFT INTO LONG SHAKAVILLE, DROP OFF PASSENGER AND PICK UP TURN LEFT TO BAUHINIA RIGHT TO MDIMA RIGHT TO MAFAVUKE, RIGHT TO NOBAMBA RIGHT TO MFECANE AND DROP
12.13	KZNNRCBC601N FROM STANGER		R TAXI RANK ON THE SAME ROUTE. LEFT INTO GLEDMILL ROAD, TURN RIGHT INTO KING SHAKA PROCEED INTO DOESBURG P PASSENGERS AND RETURN TO STANGER TAXI RANK ON THE SAME ROUTE.
12.14	KZNNRCBC601N FROM STANGER DOESBURGH RC	S112549 - STANGER TO DORINGKOP TAXI RANK RIGHT INTO BALCOMB STREET	LEFT INTO GLEDOMILL ROAD, TURN RIGHT INTO KING SHAKA ROAD PROCEED ALONG A PASS EMPUMELELO CLINIC LEFT INTO DORINGKOP DROP AND PICK UP PASSENGERS
12.15	KZNNRCBC601N FROM STANGER GROUTVILLE CL	S112580 - STANGER TO CHARLOTEDALE TAXI RANK, TURN RIGHT INTO GLEDOW MI INIC PASS ALDENVILLE PRIMARY SCHOOL I	ILL ROAD, TURN RIGHT INTO R102 PROCEED ALONG R102,, TURN LEFT AND PASS PASS THE CHARLOTEDALE RAILWAY STATION, TURN LEFT TO CHARLOTEDALE INFORMAL INR TO STANGER TAXI RANK ON THE SAME ROUTE.
12.16	KZNNRCBC601N FROM STANGER RIGHT TO R102	S112611 - STANGER TO CRANBROOK TAXI RANK RIGHT TO BALCOMB STREET L PASSING CRANBROOK ROAD PROCEED AL	EFT TO CHIEF ALBERT STREET PROCEED PASSING STANGER POLICE STATION, TURN ONG CRANBOOK ROAD AND PASS ZILUNGISELE PRIOMARY SCHOOL AND MGIGIMBE K PICK AND DROP PASSENGERS AND RETURN TO STANGER TAXI RANK ON THE SAME
12.17	FROM STANGER NOKUKHANYA L		REET AND LEFT TO ALBERT LUTHULI STREET JOIN R102 PROCEED AND TURN RIGHT TO URN LEFT AT THE T JUNCTION PASS THE GRAVE YARD AT MELANDA TO DROP OF AND NK ON THE SAME ROUTE.
12.18	FROM STANGER STRAIGHT UNTIL FREEWAY, TURN	YOU JOIN N2 SOUTH FREEWAY PROCEED	N, RIGHT TO GLEDOW MILL ROAD, LEFT TO R102 TURN RIGHT TO JOIN R74 PROCEED AND TURN TO THE FIRST LEFT TURN OFF, TURN RIGHT TO D226 AND CROSS OVER N2 S B&B TO ETHEMBENI TWO DROP OFF AND PICK UP PASSENGERS AND RETURN TO
12.19	FROM STANGER	RIGHT TO JOIN R102 TURN LEFT TINLEY MA	TURN LEFT INTO CHIEF ALBERT LUTHULI STREET PROCEED PASSING STANGER POLICE NOR ROAD PASS UNDERNEATH THE BRIDGE PROCEED STRAIGHT TO TINLEY MANOR ETURN TO STANGER TAXI RANK ON THE SAME ROUTE.
12.20	KZNNRCBC601N FROM STANGER UNTIL TURN LEF	S112735 - STANGER TO EMPANGENI TAXI RANK TURN LEFT TO BALCOMB STRE T TO R34 TURN RIGHT TO UNNAMED ROAD	ET TURN RIGHT TO GLEDOW MILL TURN LEFT TO R102 NORTH, PROCEED STRAIGHT) AFTER MAXWELL TURN RIGHT TO COMMERCIAL ROAD AND TURN RIGHT INTO AND RETURN TO STANGER TAXI RANK ON THE SAME ROUTE.
12.21	FROM STANGER JOIN N2 NORTH	FREEWAY PASS MTHUNZINI TOLL PLAZA, P	TURN RIGHT INTO GLEDOW MILL ROAD LEFT INTO R102 RIGHT INTO R74 PROCEED TO ROCEED UNTIL TURN RIGHT TO JOIN TO JOIN R618 TURN LEFT TO INYATHI ROAD AND PICK UP RETURN TO STANGER TAXI RANK ON THE SAME ROUTE.
12.22	FROM STANGER INTO R74 PASS TURN LEFT TO C	STANGER KEARSENEY, DROP OFF PASSEN	DUBE REET TURN LEFT TO GLEDOW MILL TURN RIGHT INTO KING SHAKA STREET TURN LEFT GERS PASS KWANYONGO SPAZA SHOP AT MADUNDUBE AND DROP OF PASSENGERS TO EMKHAMBINI STOP AT MADUNDUBE, DROP OFF AND PICK UP AT RETURN TO
12.23	FROM STANGER		IRN LEFT TO GLEDOW MILL ROAD, TURN RIGHT TO KING SHAKA ROAD PROCEED ALONG ROP OFF PASSENGERS AND RETURN TO STANGER TAXI RANK ON THE SAME ROUTE.
12.24	FROM STANGER STATION, TURN	S112921 - STANGER TO DRIEFONTEIN TAXI RANK, RIGHT BALCOMBE STREET, TL RIGHT TO R102 PROCEED ALONG R102, TU IGERS AND RETURN TO STANGER TAXI RA	JRN LEFT TO CHIEF ALBERT LUTHULI STREET PROCEED PASSING STANGER POLICE RN RIGHT ON COMPENSATION ROAD PROCEED TO DRIEFONTEIN TAXI RANK DROP AND NK ON THE SAME ROUTE.
12.25	FROM STANGER ALONG R102 TU	RN LEFT SALT ROCK ROAD AND CROSSOVE RS PASSING CBD TO BP GARAGE TO SHEFI	EET TURN RIGHT TO GLEDOW MILL ROAD PROCEED AND TURN RIGHT TO JOIN R102 ER N2 FREEWAY INTO SHEFIELD BEACH ROAD PROCEED SHEFIELD BEACH ROAD DROP IELD BEACH DROP OFF AND PICK UP PASSENGERS AND RETURN TO STANGER TAXI RANK
12.26	FROM STANGER R74, PROCEED		REET TURN LEFT INTO GLEDOW MILL ROUTE, RIGHT INTO KING SHAKA STREET LEFT INTO O GREYTOWN TAXI RANK DROP OFF AND PICK UP PASSENGERS RETURN TO STANGER
12.27	KZNNRCBC601N FROM STANGER	S113076 - STANGER TO TETE TAXI RANK TURN INTO BALCOMB STREET	TURN LEFT INTO CHIEF ALBERT LUTHULI PROCEED PASSING STANGER POLICE STATION DROP OFF AND PICK UP PASSENGER AND RETURN TO STANGER TAXI RANK ON THE
12.28	FROM STANGER R102 TURN RIGH		TURN LEFT INTO CHIEF ALBERT STREET PASSING STANGER POLICE STATION TURN INTO IOL TURN LEFT PROCEED TO SHOMBELA TOWNSHIP DROP OFF AND PICK UP PASSENGER FE.
12.29	KZNNRCBC601N FROM STANGER R102 TURN RIGH	S113169 - STANGER TO NKOBONGO TAXI RANK TURN INTO BALCOMB STREET	TURN LEFT INTO CHIEF ALBERT STREET PASSING STANGER POLICE STATION TURN INTO OBONGO TOWNSHIP DROP OFF AND PICK UP PASSENGER AND RETURN TO STQANGER
12.30	KZNNRCBC601N FROM STANGER	S113200 - STANGER TO SHAKASKRAAL (NK TAXI RANK TURN INTO BALCOMB STREET	OBONGO) TURN LEFT INTO CHIEF ALBERT STREET PASSING STANGER POLICE STATION TURN INTO ROAD PROCEED TO NKOBONGO TOWNSHIP DROP OFF AND PICK UP PASSENGER AND





LGKZNG35-2023-NOV

REGION: ALL

12.31	KZNNRCBC601NS113231 - STANGER TO GROUTVILLE FROM STANGER TAXI RANK TURN INTO BALCOMB STREET TURN LEFT INTO CHIEF ALBERT STREET PASSING STANGER POLICE STATIONTURN RIGHT TO JOIN R102 PASSING NONHLEVU HIGH SCHOOL AT GROUTVILLE DROP OFF AND PICK UP PASSENGER AND TURN RIGHT TO D393 AT GROUTVILLE DROP OFF AND PICK UP PASSENGERS AND RETURN TO STANGER TAXI RANK ON THE SAME ROUTE.
12.32	KZNNRCBC601NS113417 - STANGER TO NYATHIKAZI FROM STANGER TAXI RANK TURN INTO BALCOMB STREET TURN RIGHT GELDOW MILL ROAD, TURN LEFT INTO R102, TURN LEFT TO DARNALL ROAD, TURN LEFT AND PROCEED NYATHIKAZI PROCEED TO NYATHIKAZI DROP OFF AND PICK UP PASSENGER AND RETURN TO STANGER TAXI RANK ON THE SAME ROUTE
12.33	KZNNRCBC601NS113479 - STANGER TO HLOMENDLINI. FROM STANGER TAXI RANK TURN LEFT INTO BALCOMB STREET TURN RIGHT INTO GLEDOW MILL ROAD, TURN LEFT INTO R102 PROCEED, TURN LEFT BDWOOD ROAD PASS BP GARAGE PROCEED HLOMENDLINI TOWNSHIP DROP OF AND PICK UP PASSENGERS AND RETURN TO STANGER TAXI
	RANK ON THE SAME ROUTE.

		transport Department: Transport Province of KwaZulu-Natal		GAZETTE LGKZNG35-2023-NOV REGION: ALL
1)	Application Num	iber: APP0166314	2)	Gazette Number: LGKZNG35-2023-NOV
3)	Applicant: SN N ID NO. 85032856 Association: ST		4)	Applicant Address: P O BOX 4555 KWADUKUZA
5)	Existing Licence ID NO. NOT APP	Holder: NOT APPLICABLE LICABLE	6)	4450 Existing Licence Holder Address: NOT APPLICABLE
7)	Type of applicat	ion: NEW OPERATING LICENCE	8)	Operating Licence Number: NOTAVAILABLE
9)	Vehicle Type: M	NIBUS	10)	1 X 15 (SEATED) + 0 (STANDING)
11)	Region: ILEMBE			
12.1	FROM STANGER GLEDOWMILL RO PASS MTUNZINI, PROCEED AND T	DAD, TURN LEFT INTO R102 PASSING MANDINI ,GINGINDLO PASS EMPANGENI USING R102 JOIN N2 TO MTUBATUBA P	OVU AND PASS HLU DROP OI	EET, TURN LEFT INTO BALCOMB STREET, TURN RIGHT INTO TURN LEFT INTO R66, TURN RIGHT INTO R102 TO MTHUNZINI, HLUWE, PASS MKHUZE, TURN RIGHT INTO P522/1 PASS JOZINI F PASSENGERS PROCEED AND JOIN R22, PROCEED UNTIL ASSENGERS AND BACK TO STANGER TAXI RANK)
12.2	FROM STANGER ROAD, TURN RIC SHAKASKRAAL F SIZANI SCHOOL, PROCEED AND PICK UP PASSEF CALTEX GARAG TO STANGER TA PASS UMHLALI	SHT INTO R102 PASS NTSHAWINI, MELLVILLE, GROUTVILLE VAILWAY STATION (PICK AND DROP) PROCEED AND TURN PASS SHELL GARAGE, PASS SALT ROCK HOTEL, JOIN DO TURN RIGHT INTO COMPENSATION BEACH BOULEVARD RC GERS), RETURN USING COMPENSATION BEACH ROAD, T E PROCEED TO A TRAFFIC CIRCLE AND TURN LEFT INTO B XI RANK USING BALLITO DRIVE TURN LEFT TO JOIN N2 PR	START I N LEFT IN LPHIN CF DAD PRO URN LEF BALLITO E OCEED	RN LEFT INTO BALCOMB STREET, TURN RIGHT INTO GLEDOWMILL PICKING UP AND DROPPING OFF AT ETETE PROCEED TO TO SALT ROCK ROAD CROSS N2 FREEWAY PROCEED PASS ESCENT ROAD, JOIN OCEAN DRIVE, JOIN DOLPHIN CRESCENT CEED AND TURN INTO TAXI STOP NEXT TO SPAR (DROP OFF AND T TO JOIN HAWKINS ROAD, LEFT INTO BALLITO DRIVE PASS USINESS PARK (DROP OFF AND PICK UP PASSENGERS) RETURN 'URN LEFT TO JOIN SALT ROCK ROAD, TURN RIGHT TO JOIN R102 JTHULI STREET, TURN RIGHT INTO BALCOMB STREET AND TURN
12.3	FROM STANGER STREET, TURN F AND PROCEED V LEFT TO BHAMB RANK (DROP OF	RIGHT INTO MAHTMA GHANDI STREET WHICH BECOMES AI VITH R74 PROCEED AND TURN LEFT INTO R33 PROCEED P ATHA ROAD WHICH BECOMES DR CHOTA MOTALA ROAD B F AND PICK UP PASSENGERS TO STANGER TAXI RANK US	LBERT LU PASSING BECOMIN	ET, TURN RIGHT INTO BALCOMB STREET, TURN LEFT INTO CATO JTHULI STREET, JOIN R74, PASS MAPHUMULO, PASS KRANSKOP SEVEN OAK, PASS NEW HANOVER PROCEED WITH R33 AND TURN G CHURCH STREET TURN LEFT TO PIETERMARITZBURG TAXI SAME ROUTE).
12.4	22027Q2206W100191815 - STANGER TO DARNALL FROM STANGER TAXI RANK AT THE CORNER OF CATO STREET AND BALCOMB STREET, TURN LEFT INTO BALCOMB STREET, TURN RIGHT INTO GLEDOWMILL ROAD, TURN LEFT INTO R102 TURN LEFT INTO D159 CROSS RAILWAY BRIDGE (PICK AND DROP PASSENGERS) PROCEED AND TURN RIGHT, CROSS A BRIDGE TOWARDS HULLET SUGARMILL DROP OFF AND PICK UP PASSENGERS AT THE CORNER OF NALLAH AND SAMARDEE ROAD IN DARNALL.			
12.5	_	0191818 - STANGER TO MANDENI.		
	ROAD, TURN LEI PROCEED AND 1	T TO JOIN R102 PROCEED PASSING NEWGEUDELAND, DA	RNAL, ZI	RN LEFT INTO BALCOMB STREET, TURN RIGHT INTO GLEDOWMILL NKWAZI, FORT PEARSON TUGELA, TURN LEFT TO JOIN D258 ROBOTS, PROCEED AND TURN LEFT INTO MANDENI TAXI RANK, NG THE SAME ROUTE.
12.6	22027Q220HJ001	97122 - STANGER TO BALLITO BAY.		
	FROM STANGER TAXI RANK AT THE CORNER OF CATO AND BALCOMB STREET, TURN LEFT INTO BALCOMB STREET, TURN RIGHT INTO GLEDOWMILL ROAD, TURN RIGHT INTO R102 PASS NTSHAWINI, MELLVILLE, GROUTVILLE START PICKING UP AND DROPPING OFF AT ETETE PROCEED TO SHAKASKRAAL RAILWAY STATION (PICK AND DROP) PROCEED AND TURN LEFT INTO SALT ROCK ROAD CROSS N2 FREEWAY PROCEED PASS SIZANI SCHOOL, PASS SHELL GARAGE, PASS SALT ROCK HOTEL, JOIN DOLPHIN CRESCENT ROAD, JOIN OCEAN DRIVE, JOIN DOLPHIN CRESCENT PROCEED AND TURN RIGHT INTO COMPENSATION BEACH BOULEVARD ROAD PROCEED AND TURN INTO TAXI STOP NEXT TO SPAR (DROP OFF AND PICK UP PASSENGERS), RETURN USING COMPENSATION BEACH ROAD, TURN LEFT TO JOIN HAWKINS ROAD, LEFT INTO BALLITO DRIVE PASS CALTEX GARAGE PROCEED TO A TRAFFIC CIRCLE AND TURN LEFT INTO BALIET O JOIN N2 PRACK (DROP OFF AND PICK UP PASSENGERS), STANISCH TO STANGER TAXI RANK USING BALLITO DRIVE TURN LEFT TO JOIN N2 PROCEED TURN LEFT TO JOIN SALT ROCK ROAD, TURN RIGHT TO JOIN R102 PASS UMHLALI POLICE STATION, PASS STANGER POLICE STATION JOIN ALBERT LUTHULI STREET, TURN RIGHT INTO BALCOMB STREET AND TURN LEFT INTO STANGER TAXI RANK (DROP OFF AND PICK UP PASSENGERS).			
12.7	FROM STANGER STATION JOIN R	S112332 - STANGER TO NTSHAWINI TAXI RANK TURN RIGHT TO BALCOMB STREET TURN LEF' 102 TURN RIGHT AT GLEDOW CROSSING AND TURN RIGHT RS AND RETURN TO STANGER TAXI RANK ON THE SAME.	T INTO C F INTO N	HIEF ALBERT STREET PROCEED STANGER PASSING POLICE SHAWINI AREA THEN LEFT AT MAGANGA COTTAGE TO DROP AND
12.8	KZNNRCBC601NS112363 - STANGER TO THEMBENI ONE FROM STANGER TAXI RANK TURN LEFT TO BALCOMB STREET TURN RIGHT TO R102, TURN LEFT BEFORE PASSING GROUTVILLE HIGH SCHOOL THEN INTO D226 AT THEMBENI ONE (MJOSTY STOP) TO DROP OFF AND PICK UP PASSENGERS AND RETURN TO STANGER TAXI RANK ON THE SAME ROUTE.			
12.9	FROM STANGER MILL ROAD PASS	SING GLEDOW SUGAR MILL DROP OFF PASSENGERS TO G	LEDOW	LEDOW MILL ROAD CROSS R102 THEN PROCEED ALONG GLEDOW MINI MARKET AND DROP OFF AND PICK UP PASSENGERS RS AND RETURN TO STANGER TAXI RANK IN THE SAME ROUTE.
12.10	FROM STANGER	S112425 - STANGER TO BLYTHEDALE BEACH TAXI RANK TURN LEFT INTO BALCOMB STREET, RIGHT IN YTHEDALE BEACH TO DROP OFF AND PICK UP PASSENGE		OW MILL ROAD TURN LEFT INTO R102 TURN RIGHT INTO R74 RETURN TO STANGER TAXI RANK ON THE SAMEROUTE.
12.11	FROM STANGER	S112456 - STANGER TO NEWGEELERLAND TAXI RANK LEFT BALCOMB STREET, TURN RIGHT TO GLE ID DROP OFF AND PICK UP PASSENGERS AND RETURN TO		

3		transport Department: Transport	GAZETTE LGKZNG35-2023-NOV
	Strending State	Province of KwaZulu-Natal	REGION: ALL
2.12	FROM STANGER MAHATMA GANE	DI ROAD TURN RIGHT INTO CATO STREET ALON	TURN LEFT INTO GLEDOW MILL RAOD TURN RIGHT INTO KING SHAKA, TURN LEFT INTO G SHAKAVILLE, DROP OFF PASSENGER AND PICK UP TURN LEFT TO BAUHINIA RIGHT VIDIMA RIGHT TO MAFAVUKE, RIGHT TO NOBAMBA RIGHT TO MFECANE AND DROP XI RANK ON THE SAME ROUTE.
2.13	FROM STANGER		T INTO GLEDMILL ROAD, TURN RIGHT INTO KING SHAKA PROCEED INTO DOESBURG SSENGERS AND RETURN TO STANGER TAXI RANK ON THE SAME ROUTE.
2.14	FROM STANGER DOESBURGH RO	IS112549 - STANGER TO DORINGKOP R TAXI RANK RIGHT INTO BALCOMB STREET LEF DAD, TURN LEFT TO P10 PASS SHAKAMBULA PA N TO STANGER TAXI RANK ON THE SAME ROUTI	T INTO GLEDOMILL ROAD, TURN RIGHT INTO KING SHAKA ROAD PROCEED ALONG SS EMPUMELELO CLINIC LEFT INTO DORINGKOP DROP AND PICK UP PASSENGERS E.
2.15	FROM STANGER GROUTVILLE CL		OAD, TURN RIGHT INTO R102 PROCEED ALONG R102,, TURN LEFT AND PASS 5 THE CHARLOTEDALE RAILWAY STATION, TURN LEFT TO CHARLOTEDALE INFORMAL TO STANGER TAXI RANK ON THE SAME ROUTE.
2.16	KZNNRCBC601N FROM STANGEF RIGHT TO R102	IS112611 - STANGER TO CRANBROOK R TAXI RANK RIGHT TO BALCOMB STREET LEFT PASSING CRANBROOK ROAD PROCEED ALONG	TO CHIEF ALBERT STREET PROCEED PASSING STANGER POLICE STATION, TURN CRANBOOK ROAD AND PASS ZILUNGISELE PRIOMARY SCHOOL AND MGIGIMBE CK AND DROP PASSENGERS AND RETURN TO STANGER TAXI RANK ON THE SAME
2.17	FROM STANGER NOKUKHANYA L	IS112642 - STANGER TO GROUTVILLE TAXI RANK TURN RIGHT TO BALCOMB STREET UTHULI STREET PASS LUTHULI MUSEUM, TURN NGERS AND RETURN TO STANGER TAXI RANK C	AND LEFT TO ALBERT LUTHULI STREET JOIN R102 PROCEED AND TURN RIGHT TO LEFT AT THE T JUNCTION PASS THE GRAVE YARD AT MELANDA TO DROP OF AND IN THE SAME ROUTE.
2.18	FROM STANGER STRAIGHT UNTIL FREEWAY, TUR	L YOU JOIN N2 SOUTH FREEWAY PROCEED AND	GHT TO GLEDOW MILL ROAD, LEFT TO R102 TURN RIGHT TO JOIN R74 PROCEED) TURN TO THE FIRST LEFT TURN OFF, TURN RIGHT TO D226 AND CROSS OVER N2 AMP;B TO ETHEMBENI TWO DROP OFF AND PICK UP PASSENGERS AND RETURN TO
2.19	FROM STANGER	RIGHT TO JOIN R102 TURN LEFT TINLEY MANOR	I LEFT INTO CHIEF ALBERT LUTHULI STREET PROCEED PASSING STANGER POLICE ROAD PASS UNDERNEATH THE BRIDGE PROCEED STRAIGHT TO TINLEY MANOR RN TO STANGER TAXI RANK ON THE SAME ROUTE.
2.20	FROM STANGER	T TO R34 TURN RIGHT TO UNNAMED ROAD AFT	'URN RIGHT TO GLEDOW MILL TURN LEFT TO R102 NORTH, PROCEED STRAIGHT ER MAXWELL TURN RIGHT TO COMMERCIAL ROAD AND TURN RIGHT INTO RETURN TO STANGER TAXI RANK ON THE SAME ROUTE.
2.21	FROM STANGER JOIN N2 NORTH	FREEWAY PASS MTHUNZINI TOLL PLAZA, PROC	IN RIGHT INTO GLEDOW MILL ROAD LEFT INTO R102 RIGHT INTO R74 PROCEED TO SEED UNTIL TURN RIGHT TO JOIN TO JOIN R618 TURN LEFT TO INYATHI ROAD AND K UP RETURN TO STANGER TAXI RANK ON THE SAME ROUTE.
2.22	FROM STANGER INTO R74 PASS TURN LEFT TO C	STANGER KEARSENEY, DROP OFF PASSENGER	E I TURN LEFT TO GLEDOW MILL TURN RIGHT INTO KING SHAKA STREET TURN LEFT S PASS KWANYONGO SPAZA SHOP AT MADUNDUBE AND DROP OF PASSENGERS EMKHAMBINI STOP AT MADUNDUBE, DROP OFF AND PICK UP AT RETURN TO
2.23	FROM STANGER	IS112890 - STANGER TO SANSOSI R TAXI RANK LEFT TO BALCOMB STREET TURN L AD TURN LEFT TO SANSOSI PICK UP AND DROP	.EFT TO GLEDOW MILL ROAD, TURN RIGHT TO KING SHAKA ROAD PROCEED ALONG OFF PASSENGERS AND RETURN TO STANGER TAXI RANK ON THE SAME ROUTE.
2.24	FROM STANGER STATION, TURN		LEFT TO CHIEF ALBERT LUTHULI STREET PROCEED PASSING STANGER POLICE RIGHT ON COMPENSATION ROAD PROCEED TO DRIEFONTEIN TAXI RANK DROP AND IN THE SAME ROUTE.
2.25	FROM STANGER ALONG R102 TU	RN LEFT SALT ROCK ROAD AND CROSSOVER N RS PASSING CBD TO BP GARAGE TO SHEFIELD	'URN RIGHT TO GLEDOW MILL ROAD PROCEED AND TURN RIGHT TO JOIN R102 2 FREEWAY INTO SHEFIELD BEACH ROAD PROCEED SHEFIELD BEACH ROAD DROP BEACH DROP OFF AND PICK UP PASSENGERS AND RETURN TO STANGER TAXI RANK
2.26	FROM STANGER R74, PROCEED		I TURN LEFT INTO GLEDOW MILL ROUTE, RIGHT INTO KING SHAKA STREET LEFT INTO REYTOWN TAXI RANK DROP OFF AND PICK UP PASSENGERS RETURN TO STANGER
2.27	KZNNRCBC601N FROM STANGEF	S113076 - STANGER TO TETE R TAXI RANK TURN INTO BALCOMB STREET TUR	IN LEFT INTO CHIEF ALBERT LUTHULI PROCEED PASSING STANGER POLICE STATION IP OFF AND PICK UP PASSENGER AND RETURN TO STANGER TAXI RANK ON THE
2.28	KZNNRCBC601N FROM STANGEF R102 TURN RIGH		N LEFT INTO CHIEF ALBERT STREET PASSING STANGER POLICE STATION TURN INTO URN LEFT PROCEED TO SHOMBELA TOWNSHIP DROP OFF AND PICK UP PASSENGER
2.29	KZNNRCBC601N FROM STANGEF R102 TURN RIGH	S113169 - STANGER TO NKOBONGO R TAXI RANK TURN INTO BALCOMB STREET TUR	N LEFT INTO CHIEF ALBERT STREET PASSING STANGER POLICE STATION TURN INTO NGO TOWNSHIP DROP OFF AND PICK UP PASSENGER AND RETURN TO STQANGER
2.30	KZNNRCBC601N	S113200 - STANGER TO SHAKASKRAAL (NKOBO	NGO) N LEFT INTO CHIEF ALBERT STREET PASSING STANGER POLICE STATION TURN INTO



GAZETTE

LGKZNG35-2023-NOV

REGION: ALL

12.31	KZNNRCBC601NS113231 - STANGER TO GROUTVILLE FROM STANGER TAXI RANK TURN INTO BALCOMB STREET TURN LEFT INTO CHIEF ALBERT STREET PASSING STANGER POLICE STATIONTURN RIGHT TO JOIN R102 PASSING NONHLEVU HIGH SCHOOL AT GROUTVILLE DROP OFF AND PICK UP PASSENGER AND TURN RIGHT TO D393 AT GROUTVILLE DROP OFF AND PICK UP PASSENGERS AND RETURN TO STANGER TAXI RANK ON THE SAME ROUTE.
12.32	KZNNRCBC601NS113417 - STANGER TO NYATHIKAZI FROM STANGER TAXI RANK TURN INTO BALCOMB STREET TURN RIGHT GELDOW MILL ROAD, TURN LEFT INTO R102, TURN LEFT TO DARNALL ROAD, TURN LEFT AND PROCEED NYATHIKAZI PROCEED TO NYATHIKAZI DROP OFF AND PICK UP PASSENGER AND RETURN TO STANGER TAXI RANK ON THE SAME ROUTE
12.33	KZNNRCBC601NS113479 - STANGER TO HLOMENDLINI. FROM STANGER TAXI RANK TURN LEFT INTO BALCOMB STREET TURN RIGHT INTO GLEDOW MILL ROAD, TURN LEFT INTO R102 PROCEED, TURN LEFT BDWOOD ROAD PASS BP GARAGE PROCEED HLOMENDLINI TOWNSHIP DROP OF AND PICK UP PASSENGERS AND RETURN TO STANGER TAXI RANK ON THE SAME ROUTE.

		transport Department: Transport Province of KwaZulu-Natal		GAZETTE LGKZNG35-2023-NOV REGION: ALL	
1)	Application Nun	nber: APP0166188	2)	Gazette Number: LGKZNG35-2023-NOV	
3)	Applicant: JB K/ ID NO. 68090553 Association: ST		4)	Applicant Address: P O BOX 4555 KWADUKUZA 4450	
5)	Existing Licence ID NO. NOT APF	e Holder: NOT APPLICABLE PLICABLE	6)	Existing Licence Holder Address: NOT APPLICABLE	
7)	Type of applicat	ion: NEW OPERATING LICENCE	8)	Operating Licence Number: NOTAVAILABLE	
9)	Vehicle Type: M	INIBUS	-, 10)	1 X 14 (SEATED) + 0 (STANDING)	
11)	Region: ILEMBE		,		
12.1	FROM STANGER GLEDOWMILL R PASS MTUNZINI PROCEED AND	OAD, TURN LEFT INTO R102 PASSING MAND , PASS EMPANGENI USING R102 JOIN N2 TO TURN RIGHT INTO P55/2 PROCEED TO OPHO	DINI ,GINGINDLOVU ANE MTUBATUBA PASS HLU DNDWENI AND DROP O	REET, TURN LEFT INTO BALCOMB STREET, TURN RIGHT INTO) TURN LEFT INTO R66, TURN RIGHT INTO R102 TO MTHUNZINI, JHLUWE, PASS MKHUZE, TURN RIGHT INTO P522/1 PASS JOZINI IFF PASSENGERS PROCEED AND JOIN R22, PROCEED UNTIL PASSENGERS AND BACK TO STANGER TAXI RANK)	
12.2	FROM STANGEF ROAD, TURN RIG SHAKASKRAAL SIZANI SCHOOL PROCEED AND PICK UP PASSEI CALTEX GARAG TO STANGER TI PASS UMHLALI	GHT INTO R102 PASS NTSHAWINI, MELLVILLE RAILWAY STATION (PICK AND DROP) PROC , PASS SHELL GARAGE, PASS SALT ROCK H TURN RIGHT INTO COMPENSATION BEACH E NGERS), RETURN USING COMPENSATION BE E PROCEED TO A TRAFFIC CIRCLE AND TUR XXI RANK USING BALLITO DRIVE TURN LEFT	E, GROUTVILLE START EED AND TURN LEFT IN OTEL, JOIN DOLPHIN C SOULEVARD ROAD PRC EACH ROAD, TURN LEF IN LEFT INTO BALLITO I TO JOIN N2 PROCEED TATION JOIN ALBERT L	IRN LEFT INTO BALCOMB STREET, TURN RIGHT INTO GLEDOWMILL PICKING UP AND DROPPING OFF AT ETETE PROCEED TO VTO SALT ROCK ROAD CROSS N2 FREEWAY PROCEED PASS RESCENT ROAD, JOIN OCEAN DRIVE, JOIN DOLPHIN CRESCENT DCEED AND TURN INTO TAXI STOP NEXT TO SPAR (DROP OFF AND TT TO JOIN HAWKINS ROAD, LEFT INTO BALLITO DRIVE PASS BUSINESS PARK (DROP OFF AND PICK UP PASSENGERS) RETURN TURN LEFT TO JOIN SALT ROCK ROAD, TURN RIGHT TO JOIN R102 UTHULI STREET, TURN RIGHT INTO BALCOMB STREET AND TURN	
12.3	22027Q22068T10	191820 - STANGER TO PIETERMARITZBURG	i.		
	STREET, TURN I AND PROCEED	RIGHT INTO MAHTMA GHANDI STREET WHIC WITH R74 PROCEED AND TURN LEFT INTO R	H BECOMES ALBERT L 33 PROCEED PASSING IOTALA ROAD BECOMIN	EET, TURN RIGHT INTO BALCOMB STREET, TURN LEFT INTO CATO UTHULI STREET, JOIN R74, PASS MAPHUMULO, PASS KRANSKOP SEVEN OAK, PASS NEW HANOVER PROCEED WITH R33 AND TURN NG CHURCH STREET TURN LEFT TO PIETERMARITZBURG TAXI SAME ROUTE).	
12.4	22027Q2206W10	0191815 - STANGER TO DARNALL			
	GLEDOWMILL R	OAD, TURN LEFT INTO R102 TURN LEFT INTO	D D159 CROSS RAILWA	REET, TURN LEFT INTO BALCOMB STREET, TURN RIGHT INTO Y BRIDGE (PICK AND DROP PASSENGERS) PROCEED AND TURN PASSENGERS AT THE CORNER OF NALLAH AND SAMARDEE ROAD	
12.5	22027Q2209QU1	0191818 - STANGER TO MANDENI.			
	ROAD, TURN LE PROCEED AND	FT TO JOIN R102 PROCEED PASSING NEWG	EUDELAND, DARNAL, Z N LEFT AT THE SET OF	IRN LEFT INTO BALCOMB STREET, TURN RIGHT INTO GLEDOWMILL INKWAZI, FORT PEARSON TUGELA, TURN LEFT TO JOIN D258 ROBOTS, PROCEED AND TURN LEFT INTO MANDENI TAXI RANK, ING THE SAME ROUTE.	
12.6	22027Q220HJ00	197122 - STANGER TO BALLITO BAY.			
	FROM STANGER TAXI RANK AT THE CORNER OF CATO AND BALCOMB STREET, TURN LEFT INTO BALCOMB STREET, TURN RIGHT INTO GLEDOWMILL ROAD, TURN RIGHT INTO R102 PASS NTSHAWINI, MELLVILLE, GROUTVILLE START PICKING UP AND DROPPING OFF AT ETETE PROCEED TO SHAKASKRAAL RAILWAY STATION (PICK AND DROP) PROCEED AND TURN LEFT INTO SALT ROCK ROAD CROSS N2 FREEWAY PROCEED PASS SIZANI SCHOOL, PASS SHELL GRAGE, PASS SALT ROCK HOTEL, JOIN DOLPHIN CRESCENT ROAD, JOIN OCEAN DRIVE, JOIN DOLPHIN CRESCENT PROCEED AND TURN RIGHT INTO COMPENSATION BEACH BOULEVARD ROAD PROCEED AND TURN INTO TAXI STOP NEXT TO SPAR (DROP OFF AND PICK UP PASSENGERS), RETURN USING COMPENSATION BEACH ROAD, TURN LEFT TO JOIN HAWKINS ROAD, LEFT INTO BALLITO DRIVE PASS CALTEX GARAGE PROCEED TO A TRAFFIC CIRCLE AND TURN LEFT INTO BALLITO BUSINESS PARK (DROP OFF AND PICK UP PASSENGERS) RETURN TO STANGER TAXI RANK USING BALLITO DRIVE TURN LEFT TO JOIN ALBERT LUTHULLI STREET, TURN RIGHT INTO BALCOMB STREET AND TURN LEFT INTO STANGER TAXI RANK (DROP OFF AND PICK UP PASSENGERS).				
12.7	FROM STANGER STATION JOIN R		ND TURN RIGHT INTO N	CHIEF ALBERT STREET PROCEED STANGER PASSING POLICE ITSHAWINI AREA THEN LEFT AT MAGANGA COTTAGE TO DROP AND	
12.8	KZNNRCBC601NS112363 - STANGER TO THEMBENI ONE FROM STANGER TAXI RANK TURN LEFT TO BALCOMB STREET TURN RIGHT TO R102, TURN LEFT BEFORE PASSING GROUTVILLE HIGH SCHOOL THEN INTO D226 AT THEMBENI ONE (MJOSTY STOP) TO DROP OFF AND PICK UP PASSENGERS AND RETURN TO STANGER TAXI RANK ON THE SAME ROUTE.				
12.9	KZNNRCBC601NS112394 - STANGER TO GLEDOW MILL FROM STANGER TAXI RANK TURN LEFT TO BALCOMB STREET TURN RIGHT INTO GLEDOW MILL ROAD CROSS R102 THEN PROCEED ALONG GLEDOW MILL ROAD PASSING GLEDOW SUGAR MILL DROP OFF PASSENGERS TO GLEDOW MINI MARKET AND DROP OFF AND PICK UP PASSENGERS PROCEED TO GLEDOW MILL MINI MARKET AND DROP OFF AND PICK UP PASSENGERS AND RETURN TO STANGER TAXI RANK IN THE SAME ROUTE.				
12.10	FROM STANGEF		REET, RIGHT INTO GLEE	DOW MILL ROAD TURN LEFT INTO R102 TURN RIGHT INTO R74 RETURN TO STANGER TAXI RANK ON THE SAMEROUTE.	
12.11	FROM STANGER	IS112456 - STANGER TO NEWGEELERLAND R TAXI RANK LEFT BALCOMB STREET, TURN ND DROP OFF AND PICK UP PASSENGERS A		LL ROAD TURN RIGHT TO R102 TURN RIGHT INTO NEW SER TYAXI RANK ON THE SAME ROUTE.	

		transport	GAZETTE	
		Department: Transport Province of KwaZulu-Natal	LGKZNG35-2023-NOV REGION: ALL	
12.12	FROM STANGER MAHATMA GANI INTO SHAKAVIL	DI ROAD TURN RIGHT INTO CATO STREET ALC	T TURN LEFT INTO GLEDOW MILL RAOD TURN RIGHT INTO KING SHAKA, TURN LEFT INTO NG SHAKAVILLE, DROP OFF PASSENGER AND PICK UP TURN LEFT TO BAUHINIA RIGHT O MDIMA RIGHT TO MAFAVUKE, RIGHT TO NOBAMBA RIGHT TO MFECANE AND DROP TAXI RANK ON THE SAME ROUTE.	
12.13	FROM STANGER	NS112518 - STANGER TO LINDELANI R TAXI RANK RIGHT INTO BALCOMB STREET L TO LINDELANI ROAD DROP OFF AND PICK UP I	EFT INTO GLEDMILL ROAD, TURN RIGHT INTO KING SHAKA PROCEED INTO DOESBURG ASSENGERS AND RETURN TO STANGER TAXI RANK ON THE SAME ROUTE.	
12.14	KZNNRCBC601NS112549 - STANGER TO DORINGKOP FROM STANGER TAXI RANK RIGHT INTO BALCOMB STREET LEFT INTO GLEDOMILL ROAD, TURN RIGHT INTO KING SHAKA ROAD PROCEED ALONG DOESBURGH ROAD, TURN LEFT TO P10 PASS SHAKAMBULA PASS EMPUMELELO CLINIC LEFT INTO DORINGKOP DROP AND PICK UP PASSENGERS AND RETURN ON TO STANGER TAXI RANK ON THE SAME ROUTE.			
12.15	FROM STANGER GROUTVILLE CL	LINIC PASS ALDENVILLE PRIMARY SCHOOL PA	ROAD, TURN RIGHT INTO R102 PROCEED ALONG R102,, TURN LEFT AND PASS SS THE CHARLOTEDALE RAILWAY STATION, TURN LEFT TO CHARLOTEDALE INFORMAL N TO STANGER TAXI RANK ON THE SAME ROUTE.	
12.16	FROM STANGER RIGHT TO R102	PASSING CRANBROOK ROAD PROCEED ALO	T TO CHIEF ALBERT STREET PROCEED PASSING STANGER POLICE STATION, TURN NG CRANBOOK ROAD AND PASS ZILUNGISELE PRIOMARY SCHOOL AND MGIGIMBE PICK AND DROP PASSENGERS AND RETURN TO STANGER TAXI RANK ON THE SAME	
12.17	FROM STANGER NOKUKHANYA L		ET AND LEFT TO ALBERT LUTHULI STREET JOIN R102 PROCEED AND TURN RIGHT TO RN LEFT AT THE T JUNCTION PASS THE GRAVE YARD AT MELANDA TO DROP OF AND < ON THE SAME ROUTE.	
12.18	FROM STANGER STRAIGHT UNTI FREEWAY, TUR	IL YOU JOIN N2 SOUTH FREEWAY PROCEED A	RIGHT TO GLEDOW MILL ROAD, LEFT TO R102 TURN RIGHT TO JOIN R74 PROCEED ND TURN TO THE FIRST LEFT TURN OFF, TURN RIGHT TO D226 AND CROSS OVER N2 B&B TO ETHEMBENI TWO DROP OFF AND PICK UP PASSENGERS AND RETURN TO	
12.19	FROM STANGER STATION TURN	RIGHT TO JOIN R102 TURN LEFT TINLEY MAN	IRN LEFT INTO CHIEF ALBERT LUTHULI STREET PROCEED PASSING STANGER POLICE OR ROAD PASS UNDERNEATH THE BRIDGE PROCEED STRAIGHT TO TINLEY MANOR TURN TO STANGER TAXI RANK ON THE SAME ROUTE.	
12.20	FROM STANGER	FT TO R34 TURN RIGHT TO UNNAMED ROAD A	T TURN RIGHT TO GLEDOW MILL TURN LEFT TO R102 NORTH, PROCEED STRAIGHT FTER MAXWELL TURN RIGHT TO COMMERCIAL ROAD AND TURN RIGHT INTO ND RETURN TO STANGER TAXI RANK ON THE SAME ROUTE.	
12.21	FROM STANGER JOIN N2 NORTH	I FREEWAY PASS MTHUNZINI TOLL PLAZA, PR	URN RIGHT INTO GLEDOW MILL ROAD LEFT INTO R102 RIGHT INTO R74 PROCEED TO OCEED UNTIL TURN RIGHT TO JOIN TO JOIN R618 TURN LEFT TO INYATHI ROAD AND ICK UP RETURN TO STANGER TAXI RANK ON THE SAME ROUTE.	
12.22	FROM STANGER INTO R74 PASS TURN LEFT TO	STANGER KEARSENEY, DROP OFF PASSENG	JBE EET TURN LEFT TO GLEDOW MILL TURN RIGHT INTO KING SHAKA STREET TURN LEFT ERS PASS KWANYONGO SPAZA SHOP AT MADUNDUBE AND DROP OF PASSENGERS O EMKHAMBINI STOP AT MADUNDUBE, DROP OFF AND PICK UP AT RETURN TO	
12.23	FROM STANGER	NS112890 - STANGER TO SANSOSI R TAXI RANK LEFT TO BALCOMB STREET TUR AD TURN LEFT TO SANSOSI PICK UP AND DR(N LEFT TO GLEDOW MILL ROAD, TURN RIGHT TO KING SHAKA ROAD PROCEED ALONG OP OFF PASSENGERS AND RETURN TO STANGER TAXI RANK ON THE SAME ROUTE.	
12.24	FROM STANGER STATION, TURN		N LEFT TO CHIEF ALBERT LUTHULI STREET PROCEED PASSING STANGER POLICE N RIGHT ON COMPENSATION ROAD PROCEED TO DRIEFONTEIN TAXI RANK DROP AND < ON THE SAME ROUTE.	
12.25	FROM STANGER ALONG R102 TU	JRN LEFT SALT ROCK ROAD AND CROSSOVEF ERS PASSING CBD TO BP GARAGE TO SHEFIE	T TURN RIGHT TO GLEDOW MILL ROAD PROCEED AND TURN RIGHT TO JOIN R102 RN2 FREEWAY INTO SHEFIELD BEACH ROAD PROCEED SHEFIELD BEACH ROAD DROP LD BEACH DROP OFF AND PICK UP PASSENGERS AND RETURN TO STANGER TAXI RANK	
12.26	FROM STANGER R74, PROCEED		ET TURN LEFT INTO GLEDOW MILL ROUTE, RIGHT INTO KING SHAKA STREET LEFT INTO GREYTOWN TAXI RANK DROP OFF AND PICK UP PASSENGERS RETURN TO STANGER	
12.27	FROM STANGER	NS113076 - STANGER TO TETE R TAXI RANK TURN INTO BALCOMB STREET T 102 PROCEED TUR4 RIGHT TETE TOWNSHIP D	URN LEFT INTO CHIEF ALBERT LUTHULI PROCEED PASSING STANGER POLICE STATION ROP OFF AND PICK UP PASSENGER AND RETURN TO STANGER TAXI RANK ON THE	
12.28	KZNNRCBC601N FROM STANGER R102 TURN RIG		JRN LEFT INTO CHIEF ALBERT STREET PASSING STANGER POLICE STATION TURN INTO TURN LEFT PROCEED TO SHOMBELA TOWNSHIP DROP OFF AND PICK UP PASSENGER	
12.29	FROM STANGER R102 TURN RIG		JRN LEFT INTO CHIEF ALBERT STREET PASSING STANGER POLICE STATION TURN INTO BONGO TOWNSHIP DROP OFF AND PICK UP PASSENGER AND RETURN TO STQANGER	
12.30	FROM STANGER R102 INTO SHAR	NS113200 - STANGER TO SHAKASKRAAL (NKO R TAXI RANK TURN INTO BALCOMB STREET TI KASKRAAL CBD TURN RIGHT INTO SCHOOL R ANGER TAXI RANK ON THE SAME ROUTE.	BONGO) JRN LEFT INTO CHIEF ALBERT STREET PASSING STANGER POLICE STATION TURN INTO DAD PROCEED TO NKOBONGO TOWNSHIP DROP OFF AND PICK UP PASSENGER AND	





KZNNRCBC601NS113231 - STANGER TO GROUTVILLE FROM STANGER TAXI RANK TURN INTO BALCOMB STREET TURN LEFT INTO CHIEF ALBERT STREET PASSING STANGER POLICE STATIONTURN RIGHT TO JOIN R102 PASSING NONHLEVU HIGH SCHOOL AT GROUTVILLE DROP OFF AND PICK UP PASSENGER AND TURN RIGHT TO D393 AT GROUTVILLE DROP OFF AND PICK UP PASSENGERS AND RETURN TO STANGER TAXI RANK ON THE SAME ROUTE.
 KZNNRCBC601NS113417 - STANGER TO NYATHIKAZI FROM STANGER TAXI RANK TURN INTO BALCOMB STREET TURN RIGHT GELDOW MILL ROAD, TURN LEFT INTO R102, TURN LEFT TO DARNALL ROAD, TURN LEFT AND PROCEED NYATHIKAZI PROCEED TO NYATHIKAZI DROP OFF AND PICK UP PASSENGER AND RETURN TO STANGER TAXI RANK ON THE SAME ROUTE
KZNNRCBC601NS113479 - STANGER TO HLOMENDLINI. FROM STANGER TAXI RANK TURN LEFT INTO BALCOMB STREET TURN RIGHT INTO GLEDOW MILL ROAD, TURN LEFT INTO R102 PROCEED, TURN LEFT BDWOOD ROAD PASS BP GARAGE PROCEED HLOMENDLINI TOWNSHIP DROP OF AND PICK UP PASSENGERS AND RETURN TO STANGER TAXI RANK ON THE SAME ROUTE.

		transport Department: Transport		GAZETTE LGKZNG35-2023-NOV REGION: ALL		
	A STATUTE STATE	Province of KwaZulu-Natal		REGION. ALL		
1) 3)	Applicant: JB K. ID NO. 6809055		2) 4)	Gazette Number: LGKZNG35-2023-NOV Applicant Address: P O BOX 4555 KWADUKUZA 4450		
5)	Existing Licenc ID NO. NOT APP	B Holder: NOT APPLICABLE CLICABLE	6)	Existing Licence Holder Address: NOT APPLICABLE		
7)	Type of applicat	ion: NEW OPERATING LICENCE	8)	Operating Licence Number: NOTAVAILABLE		
9)	Vehicle Type: M	INIBUS	10)	1 X 15 (SEATED) + 0 (STANDING)		
11)	Region: ILEMBE					
12.1	FROM STANGER GLEDOWMILL R PASS MTUNZINI PROCEED AND	OAD, TURN LEFT INTO R102 PASSING MANDINI ,C , PASS EMPANGENI USING R102 JOIN N2 TO MTUI TURN RIGHT INTO P55/2 PROCEED TO OPHONDW	GINGINDLOVU AND BATUBA PASS HLU VENI AND DROP O	REET, TURN LEFT INTO BALCOMB STREET, TURN RIGHT INTO I TURN LEFT INTO R66, TURN RIGHT INTO R102 TO MTHUNZINI, JHLUWE, PASS MKHUZE, TURN RIGHT INTO P522/1 PASS JOZINI FF PASSENGERS PROCEED AND JOIN R22, PROCEED UNTIL ASSENGERS AND BACK TO STANGER TAXI RANK)		
12.2	FROM STANGEF ROAD, TURN RI SHAKASKRAAL SIZANI SCHOOL PROCEED AND PICK UP PASSE CALTEX GRAAG TO STANGER T/ PASS UMHLALI	3HT INTO R102 PASS NTSHAWINI, MELLVILLE, GR RAILWAY STATION (PICK AND DROP) PROCEED. PASS SHELL GARAGE, PASS SALT ROCK HOTEL TURN RIGHT INTO COMPENSATION BEACH BOULI VGERS), RETURN USING COMPENSATION BEACH E PROCEED TO A TRAFFIC CIRCLE AND TURN LE XI RANK USING BALLITO DRIVE TURN LEFT TO J	OUTVILLE START I AND TURN LEFT IN ,JOIN DOLPHIN CI EVARD ROAD PRO ROAD , TURN LEF FT INTO BALLITO E DIN N2 PROCEED DN JOIN ALBERT LU	RN LEFT INTO BALCOMB STREET, TURN RIGHT INTO GLEDOWMILL PICKING UP AND DROPPING OFF AT ETETE PROCEED TO ITO SALT ROCK ROAD CROSS N2 FREEWAY PROCEED PASS RESCENT ROAD, JOIN OCEAN DRIVE, JOIN DOLPHIN CRESCENT CEED AND TURN INTO TAXI STOP NEXT TO SPAR (DROP OFF AND T TO JOIN HAWKINS ROAD, LEFT INTO BALLITO DRIVE PASS JUSINESS PARK (DROP OFF AND PICK UP PASSENGERS) RETURN IURN LEFT TO JOIN SALT ROCK ROAD, TURN RIGHT TO JOIN R102 JTHULI STREET, TURN RIGHT INTO BALCOMB STREET AND TURN		
12.3	22027Q22068T1	191820 - STANGER TO PIETERMARITZBURG.				
	STREET, TURN AND PROCEED LEFT TO BHAME	RIGHT INTO MAHTMA GHANDI STREET WHICH BEI WITH R74 PROCEED AND TURN LEFT INTO R33 PF	COMES ALBERT LU ROCEED PASSING LA ROAD BECOMIN	ET, TURN RIGHT INTO BALCOMB STREET, TURN LEFT INTO CATO JTHULI STREET, JOIN R74, PASS MAPHUMULO, PASS KRANSKOP SEVEN OAK, PASS NEW HANOVER PROCEED WITH R33 AND TURN IG CHURCH STREET TURN LEFT TO PIETERMARITZBURG TAXI SAME ROUTE).		
12.4	FROM STANGER GLEDOWMILL R	OAD, TURN LEFT INTO R102 TURN LEFT INTO D15	9 CROSS RAILWAY	REET, TURN LEFT INTO BALCOMB STREET, TURN RIGHT INTO Y BRIDGE (PICK AND DROP PASSENGERS) PROCEED AND TURN PASSENGERS AT THE CORNER OF NALLAH AND SAMARDEE ROAD		
12.5	FROM STANGER ROAD, TURN LE PROCEED AND	FT TO JOIN R102 PROCEED PASSING NEWGEUDE	LAND, DARNAL, Z T AT THE SET OF	RN LEFT INTO BALCOMB STREET, TURN RIGHT INTO GLEDOWMILL INKWAZI, FORT PEARSON TUGELA, TURN LEFT TO JOIN D258 ROBOTS, PROCEED AND TURN LEFT INTO MANDENI TAXI RANK, NG THE SAME ROUTE.		
12.6	22027Q220HJ00197122 - STANGER TO BALLITO BAY. FROM STANGER TAXI RANK AT THE CORNER OF CATO AND BALCOMB STREET, TURN LEFT INTO BALCOMB STREET, TURN RIGHT INTO GLEDOWMILL ROAD, TURN RIGHT INTO R102 PASS NTSHAWINI, MELLVILLE, GROUTVILLE START PICKING UP AND DROPPING OFF AT ETETE PROCEED TO SHAKASKRAAL RAILWAY STATION (PICK AND DROP) PROCEED AND TURN LEFT INTO SALT ROCK ROAD CROSS N2 FREEWAY PROCEED PASS SIZANI SCHOOL, PASS SHELL GARAGE, PASS SALT ROCK HOTEL JOIN DOLPHIN CRESCENT ROAD JOIN OCEAN DRIVE, JOIN DOLPHIN CRESCENT PROCEED AND TURN RIGHT INTO COMPENSATION BEACH BOULEVARD ROAD PROCEED AND TURN INTO TAXI STOP NEXT TO SPAR (DROP OFF AND PICK UP PASSENGERS), RETURN USING COMPENSATION BEACH ROAD, TURN LEFT TO JOIN HAWKINS ROAD, LEFT INTO BALLITO DRIVE PASS CALTEX GARAGE PROCEED TO A TRAFFIC CIRCLE AND TURN LEFT INTO BALLITO BUSINESS PARK (DROP OFF AND PICK UP PASSENGERS) RETURN TO STANGER TAXI RANK USING BALLITO DRIVE TURN LEFT TO JOIN N2 PROCEED TURN LEFT TO JOIN SALT ROCK ROAD, TURN RIGHT TO JOIN R102 PASS UMHLALI POLICE STATION, PASS STANGER POLICE STATION JOIN ALBERT LUTHULI STREET, TURN RIGHT INTO BALCOMB STREET AND TURN LEFT INTO STANGER TAXIR ANK (DROP OFF AND POFF AND PICK UP PASSENGERS).					
12.7	KZNNRCBC601N FROM STANGER STATION JOIN F	S112332 - STANGER TO NTSHAWINI R TAXI RANK TURN RIGHT TO BALCOMB STREET 1	IURN LEFT INTO C	HIEF ALBERT STREET PROCEED STANGER PASSING POLICE TSHAWINI AREA THEN LEFT AT MAGANGA COTTAGE TO DROP AND		
12.8	FROM STANGER	KZNNRCBC601NS112363 - STANGER TO THEMBENI ONE FROM STANGER TAXI RANK TURN LEFT TO BALCOMB STREET TURN RIGHT TO R102, TURN LEFT BEFORE PASSING GROUTVILLE HIGH SCHOOL THEN INTO D226 AT THEMBENI ONE (MJOSTY STOP) TO DROP OFF AND PICK UP PASSENGERS AND RETURN TO STANGER TAXI RANK ON THE SAME				
12.9	KZNNRCBC601NS112394 - STANGER TO GLEDOW MILL FROM STANGER TAXI RANK TURN LEFT TO BALCOMB STREET TURN RIGHT INTO GLEDOW MILL ROAD CROSS R102 THEN PROCEED ALONG GLEDOW MILL ROAD PASSING GLEDOW SUGAR MILL DROP OFF PASSENGERS TO GLEDOW MINI MARKET AND DROP OFF AND PICK UP PASSENGERS PROCED TO GLEDOW MILL MINI MARKET AND DROP OFF AND PICK UP PASSENGERS AND RETURN TO STANGER TAXI RANK IN THE SAME ROUTE.					
12.10	KZNNRCBC601NS112425 - STANGER TO BLYTHEDALE BEACH FROM STANGER TAXI RANK TURN LEFT INTO BALCOMB STREET, RIGHT INTO GLEDOW MILL ROAD TURN LEFT INTO R102 TURN RIGHT INTO R74 PROCEED TO BLYTHEDALE BEACH TO DROP OFF AND PICK UP PASSENGERS AND RETURN TO STANGER TAXI RANK ON THE SAMEROUTE.					
12.11	KZNNRCBC601NS112456 - STANGER TO NEWGEELERLAND FROM STANGER TAXI RANK LEFT BALCOMB STREET, TURN RIGHT TO GLEDOW MILL ROAD TURN RIGHT TO R102 TURN RIGHT INTO NEW GEELERLAND AND DROP OFF AND PICK UP PASSENGERS AND RETURN TO STANGER TYAXI RANK ON THE SAME ROUTE.					

2		transport Department: Transport	GAZETTE LGKZNG35-2023-NOV
~	AUTORILIES SAUTE	Province of KwaZulu-Natal	REGION: ALL
2.12	FROM STANGER MAHATMA GANE	DI ROAD TURN RIGHT INTO CATO STREET ALONG	JRN LEFT INTO GLEDOW MILL RAOD TURN RIGHT INTO KING SHAKA, TURN LEFT INTO SHAKAVILLE, DROP OFF PASSENGER AND PICK UP TURN LEFT TO BAUHINIA RIGHT DIMA RIGHT TO MAFAVUKE, RIGHT TO NOBAMBA RIGHT TO MFECANE AND DROP I RANK ON THE SAME ROUTE.
2.13	FROM STANGER		INTO GLEDMILL ROAD, TURN RIGHT INTO KING SHAKA PROCEED INTO DOESBURG SENGERS AND RETURN TO STANGER TAXI RANK ON THE SAME ROUTE.
2.14	FROM STANGER DOESBURGH RO	IS112549 - STANGER TO DORINGKOP TAXI RANK RIGHT INTO BALCOMB STREET LEFT DAD, TURN LEFT TO P10 PASS SHAKAMBULA PAS N TO STANGER TAXI RANK ON THE SAME ROUTE	INTO GLEDOMILL ROAD, TURN RIGHT INTO KING SHAKA ROAD PROCEED ALONG IS EMPUMELELO CLINIC LEFT INTO DORINGKOP DROP AND PICK UP PASSENGERS
2.15	FROM STANGER GROUTVILLE CL		DAD, TURN RIGHT INTO R102 PROCEED ALONG R102,, TURN LEFT AND PASS THE CHARLOTEDALE RAILWAY STATION, TURN LEFT TO CHARLOTEDALE INFORMAL O STANGER TAXI RANK ON THE SAME ROUTE.
2.16	FROM STANGER RIGHT TO R102	PASSING CRANBROOK ROAD PROCEED ALONG (O CHIEF ALBERT STREET PROCEED PASSING STANGER POLICE STATION, TURN RANBOOK ROAD AND PASS ZILUNGISELE PRIOMARY SCHOOL AND MGIGIMBE K AND DROP PASSENGERS AND RETURN TO STANGER TAXI RANK ON THE SAME
2.17	FROM STANGER NOKUKHANYA L	IS112642 - STANGER TO GROUTVILLE TAXI RANK TURN RIGHT TO BALCOMB STREET / UTHULI STREET PASS LUTHULI MUSEUM, TURN L VGERS AND RETURN TO STANGER TAXI RANK O	AND LEFT TO ALBERT LUTHULI STREET JOIN R102 PROCEED AND TURN RIGHT TO LEFT AT THE T JUNCTION PASS THE GRAVE YARD AT MELANDA TO DROP OF AND N THE SAME ROUTE.
2.18	FROM STANGER STRAIGHT UNTIL FREEWAY, TURI	L YOU JOIN N2 SOUTH FREEWAY PROCEED AND	HT TO GLEDOW MILL ROAD, LEFT TO R102 TURN RIGHT TO JOIN R74 PROCEED TURN TO THE FIRST LEFT TURN OFF, TURN RIGHT TO D226 AND CROSS OVER N2 .MP;B TO ETHEMBENI TWO DROP OFF AND PICK UP PASSENGERS AND RETURN TO
2.19	FROM STANGER	RIGHT TO JOIN R102 TURN LEFT TINLEY MANOR I	LEFT INTO CHIEF ALBERT LUTHULI STREET PROCEED PASSING STANGER POLICE ROAD PASS UNDERNEATH THE BRIDGE PROCEED STRAIGHT TO TINLEY MANOR IN TO STANGER TAXI RANK ON THE SAME ROUTE.
2.20	FROM STANGER	T TO R34 TURN RIGHT TO UNNAMED ROAD AFTE	JRN RIGHT TO GLEDOW MILL TURN LEFT TO R102 NORTH, PROCEED STRAIGHT R MAXWELL TURN RIGHT TO COMMERCIAL ROAD AND TURN RIGHT INTO RETURN TO STANGER TAXI RANK ON THE SAME ROUTE.
2.21	FROM STANGER JOIN N2 NORTH	FREEWAY PASS MTHUNZINI TOLL PLAZA, PROCE	N RIGHT INTO GLEDOW MILL ROAD LEFT INTO R102 RIGHT INTO R74 PROCEED TO EED UNTIL TURN RIGHT TO JOIN TO JOIN R618 TURN LEFT TO INYATHI ROAD AND UP RETURN TO STANGER TAXI RANK ON THE SAME ROUTE.
2.22	FROM STANGER INTO R74 PASS TURN LEFT TO C	STANGER KEARSENEY, DROP OFF PASSENGERS	TURN LEFT TO GLEDOW MILL TURN RIGHT INTO KING SHAKA STREET TURN LEFT 9 PASS KWANYONGO SPAZA SHOP AT MADUNDUBE AND DROP OF PASSENGERS MKHAMBINI STOP AT MADUNDUBE, DROP OFF AND PICK UP AT RETURN TO
2.23	FROM STANGER	S112890 - STANGER TO SANSOSI R TAXI RANK LEFT TO BALCOMB STREET TURN LE AD TURN LEFT TO SANSOSI PICK UP AND DROP C	EFT TO GLEDOW MILL ROAD, TURN RIGHT TO KING SHAKA ROAD PROCEED ALONG DFF PASSENGERS AND RETURN TO STANGER TAXI RANK ON THE SAME ROUTE.
2.24	FROM STANGER STATION, TURN		EFT TO CHIEF ALBERT LUTHULI STREET PROCEED PASSING STANGER POLICE GHT ON COMPENSATION ROAD PROCEED TO DRIEFONTEIN TAXI RANK DROP AND N THE SAME ROUTE.
2.25	FROM STANGER ALONG R102 TU	RN LEFT SALT ROCK ROAD AND CROSSOVER N2 RS PASSING CBD TO BP GARAGE TO SHEFIELD E	JRN RIGHT TO GLEDOW MILL ROAD PROCEED AND TURN RIGHT TO JOIN R102 FREEWAY INTO SHEFIELD BEACH ROAD PROCEED SHEFIELD BEACH ROAD DROP 3EACH DROP OFF AND PICK UP PASSENGERS AND RETURN TO STANGER TAXI RANK
2.26	FROM STANGER R74, PROCEED		TURN LEFT INTO GLEDOW MILL ROUTE, RIGHT INTO KING SHAKA STREET LEFT INTO EYTOWN TAXI RANK DROP OFF AND PICK UP PASSENGERS RETURN TO STANGER
2.27	FROM STANGER	IS113076 - STANGER TO TETE TAXI RANK TURN INTO BALCOMB STREET TURN 02 PROCEED TUR4 RIGHT TETE TOWNSHIP DROF	N LEFT INTO CHIEF ALBERT LUTHULI PROCEED PASSING STANGER POLICE STATION P OFF AND PICK UP PASSENGER AND RETURN TO STANGER TAXI RANK ON THE
2.28	KZNNRCBC601N FROM STANGEF R102 TURN RIGH		I LEFT INTO CHIEF ALBERT STREET PASSING STANGER POLICE STATION TURN INTO JRN LEFT PROCEED TO SHOMBELA TOWNSHIP DROP OFF AND PICK UP PASSENGER
2.29	KZNNRCBC601N FROM STANGEF R102 TURN RIGH	S113169 - STANGER TO NKOBONGO R TAXI RANK TURN INTO BALCOMB STREET TURN	I LEFT INTO CHIEF ALBERT STREET PASSING STANGER POLICE STATION TURN INTO NGO TOWNSHIP DROP OFF AND PICK UP PASSENGER AND RETURN TO STQANGER
2.30	KZNNRCBC601N	S113200 - STANGER TO SHAKASKRAAL (NKOBON	IGO) I LEFT INTO CHIEF ALBERT STREET PASSING STANGER POLICE STATION TURN INTO



GAZETTE

LGKZNG35-2023-NOV

	KZNNRCBC601NS113231 - STANGER TO GROUTVILLE FROM STANGER TAXI RANK TURN INTO BALCOMB STREET TURN LEFT INTO CHIEF ALBERT STREET PASSING STANGER POLICE STATIONTURN RIGHT TO JOIN R102 PASSING NONHLEVU HIGH SCHOOL AT GROUTVILLE DROP OFF AND PICK UP PASSENGER AND TURN RIGHT TO D393 AT GROUTVILLE DROP OFF AND PICK UP PASSENGERS AND RETURN TO STANGER TAXI RANK ON THE SAME ROUTE.
12.32	KZNNRCBC601NS113417 - STANGER TO NYATHIKAZI FROM STANGER TAXI RANK TURN INTO BALCOMB STREET TURN RIGHT GELDOW MILL ROAD, TURN LEFT INTO R102, TURN LEFT TO DARNALL ROAD, TURN LEFT AND PROCEED NYATHIKAZI PROCEED TO NYATHIKAZI DROP OFF AND PICK UP PASSENGER AND RETURN TO STANGER TAXI RANK ON THE SAME ROUTE
12.33	KZNNRCBC601NS113479 - STANGER TO HLOMENDLINI. FROM STANGER TAXI RANK TURN LEFT INTO BALCOMB STREET TURN RIGHT INTO GLEDOW MILL ROAD, TURN LEFT INTO R102 PROCEED, TURN LEFT BDWOOD ROAD PASS BP GARAGE PROCEED HLOMENDLINI TOWNSHIP DROP OF AND PICK UP PASSENGERS AND RETURN TO STANGER TAXI RANK ON THE SAME ROUTE.

		transport Department: Transport		GAZETTE LGKZNG35-2023-NOV REGION: ALL		
	All Statis	Province of KwaZulu-Natal				
1) 3)	Applicant: SS N ID NO. 6707285		2) 4)	Gazette Number: LGKZNG35-2023-NOV Applicant Address: P.O BOX 4555 STANGER		
5)	Existing Licenc ID NO. NOT APP	e Holder: NOT APPLICABLE PLICABLE	6)	4450 Existing Licence Holder Address: NOT APPLICABLE		
7)	Type of applica	tion: NEW OPERATING LICENCE	8)	Operating Licence Number: NOTAVAILABLE		
9)	Vehicle Type: N		10)	1 X 15 (SEATED) + 0 (STANDING)		
11)	Region: ILEMBE					
12.1	FROM STANGER GLEDOWMILL R PASS MTUNZIN PROCEED AND	OAD, TURN LEFT INTO R102 PASSING MANDINI ,GINGINI , PASS EMPANGENI USING R102 JOIN N2 TO MTUBATUB.	DLOVU AND A PASS HLU ND DROP OI	EET, TURN LEFT INTO BALCOMB STREET, TURN RIGHT INTO TURN LEFT INTO R66, TURN RIGHT INTO R102 TO MTHUNZINI, HLUWE, PASS MKHUZE, TURN RIGHT INTO P522/1 PASS JOZINI F PASSENGERS PROCEED AND JOIN R22, PROCEED UNTIL ASSENGERS AND BACK TO STANGER TAXI RANK)		
12.2	FROM STANGED ROAD, TURN RI SIZANI SCHOOL PROCEED AND PICK UP PASSE CALTEX GARAG TO STANGER T, PASS UMHLALI	GHT INTO R102 PASS NTSHAWINI, MELLVILLE, GROUTVII RAILWAY STATION (PICK AND DROP) PROCEED AND TL , PASS SHELL GARAGE, PASS SALT ROCK HOTEL , JOIN TURN RIGHT INTO COMPENSATION BEACH BOULEVARD NGERS), RETURN USING COMPENSATION BEACH ROAD ie PROCEED TO A TRAFFIC CIRCLE AND TURN LEFT INT AXI RANK USING BALLITO DRIVE TURN LEFT TO JOIN N2	LLE START I JRN LEFT IN DOLPHIN CF ROAD PRO , TURN LEF O BALLITO E PROCEED T N ALBERT LU	RN LEFT INTO BALCOMB STREET, TURN RIGHT INTO GLEDOWMILL PICKING UP AND DROPPING OFF AT ETETE PROCEED TO ITO SALT ROCK ROAD CROSS N2 FREEWAY PROCEED PASS RESCENT ROAD, JOIN OCEAN DRIVE, JOIN DOLPHIN CRESCENT CEED AND TURN INTO TAXI STOP NEXT TO SPAR (DROP OFF AND T TO JOIN HAWKINS ROAD, LEFT INTO BALLITO DRIVE PASS USINESS PARK (DROP OFF AND PICK UP PASSENGERS) RETURN 'URN LEFT TO JOIN SALT ROCK ROAD, TURN RIGHT TO JOIN R102 JTHULI STREET, TURN RIGHT INTO BALCOMB STREET AND TURN		
12.3		0191820 - STANGER TO PIETERMARITZBURG.				
	STREET, TURN AND PROCEED LEFT TO BHAME	FROM STANGER TAXI RANK RIGHT AT THE CORNER OF CATO AND BALCOMB STREET, TURN RIGHT INTO BALCOMB STREET, TURN LEFT INTO CATO STREET, TURN RIGHT INTO MAHTMA GHANDI STREET WHICH BECOMES ALBERT LUTHULI STREET, JOIN R74, PASS MAPHUMULO, PASS KRANSKOP AND PROCEED WITH R74 PROCEED AND TURN LEFT INTO R33 PROCEED PASSING SEVEN OAK, PASS NEW HANOVER PROCEED WITH R33 AND TURN LEFT TO BHAMBATHA ROAD WHICH BECOMES DR CHOTA MOTALA ROAD BECOMING CHURCH STREET TURN LEFT TO PIETERMARITZBURG TAXI RANK (DROP OFF AND PICK UP PASSENGERS TO STANGER TAXI RANK USING THE SAME ROUTE).				
12.4	22027Q2206W10	00191815 - STANGER TO DARNALL				
	GLEDOWMILL R	OAD, TURN LEFT INTO R102 TURN LEFT INTO D159 CROS	SS RAILWAY	EET, TURN LEFT INTO BALCOMB STREET, TURN RIGHT INTO BRIDGE (PICK AND DROP PASSENGERS) PROCEED AND TURN PASSENGERS AT THE CORNER OF NALLAH AND SAMARDEE ROAD		
12.5	22027Q2209QU1	0191818 - STANGER TO MANDENI.				
	ROAD, TURN LE PROCEED AND	FT TO JOIN R102 PROCEED PASSING NEWGEUDELAND,	DARNAL, ZI	RN LEFT INTO BALCOMB STREET, TURN RIGHT INTO GLEDOWMILL NKWAZI, FORT PEARSON TUGELA, TURN LEFT TO JOIN D258 ROBOTS, PROCEED AND TURN LEFT INTO MANDENI TAXI RANK, NG THE SAME ROUTE.		
12.6	22027Q220HJ00	197122 - STANGER TO BALLITO BAY.				
	FROM STANGER TAXI RANK AT THE CORNER OF CATO AND BALCOMB STREET, TURN LEFT INTO BALCOMB STREET, TURN RIGHT INTO GLEDOWMILL ROAD, TURN RIGHT INTO R102 PASS NTSHAWINI, MELLVILLE, GROUTVILLE START PICKING UP AND DROPPING OFF AT ETETE PROCEED TO SHAKASKRAAL RAILWAY STATION (PICK AND DROP) PROCEED AND TURN LEFT INTO SALT ROCK ROAD CROSS N2 FREEWAY PROCEED PASS SIZANI SCHOOL, PASS SHELL GARAGE, PASS SALT ROCK HOTEL, JOIN DOLPHIN CRESCENT ROCK ROAD JOIN OCEAN DRIVE, JOIN DOLPHIN CRESCENT PROCEED AND TURN RIGHT INTO COMPENSATION BEACH BOULEVARD ROAD PROCEED AND TURN INTO TAXI STOP NEXT TO SPAR (DROP OFF AND PICK UP PASSENGERS), RETURN USING COMPENSATION BEACH ROAD, TURN LEFT TO JOIN HAWKINS ROAD, LEFT INTO BALLITO DRIVE PASS CALTEX GARAGE PROCEED TO A TRAFFIC CIRCLE AND TURN LEFT INTO BALLITO DUSINESS PARK (DROP OFF AND DICK UP PASSENGERS), RETURN TO STANGER TAXI RANK USING BALLITO DRIVE TURN LEFT TO JOIN N2 PROCEED TURN LEFT TO JOIN SALT ROCK ROAD, TURN RIGHT TO JOIN R102 PASS UMHLALI POLICE STATION, PASS STANGER POLICE STATION JOIN ALBERT LUTHULI STREET, TURN RIGHT INTO BALCOMB STREET AND TURN LEFT INTO STANGER TAXI RANK (DROP OFF AND PICK UP PASSENGERS).					
12.7	FROM STANGER STATION JOIN F	KZNNRCBC601NS112332 - STANGER TO NTSHAWINI FROM STANGER TAXI RANK TURN RIGHT TO BALCOMB STREET TURN LEFT INTO CHIEF ALBERT STREET PROCEED STANGER PASSING POLICE STATION JOIN R102 TURN RIGHT AT GLEDOW CROSSING AND TURN RIGHT INTO NTSHAWINI AREA THEN LEFT AT MAGANGA COTTAGE TO DROP AND PICK PASSENGERS AND RETURN TO STANGER TAXI RANK ON THE SAME.				
12.8	FROM STANGE			2, TURN LEFT BEFORE PASSING GROUTVILLE HIGH SCHOOL THEN GERS AND RETURN TO STANGER TAXI RANK ON THE SAME		
12.9	KZNNRCBC601NS112394 - STANGER TO GLEDOW MILL FROM STANGER TAXI RANK TURN LEFT TO BALCOMB STREET TURN RIGHT INTO GLEDOW MILL ROAD CROSS R102 THEN PROCEED ALONG GLEDOW MILL ROAD PASSING GLEDOW SUGAR MILL DROP OFF PASSENGERS TO GLEDOW MINI MARKET AND DROP OFF AND PICK UP PASSENGERS PROCEED TO GLEDOW MILL MINI MARKET AND DROP OFF AND PICK UP PASSENGERS AND RETURN TO STANGER TAXI RANK IN THE SAME ROUTE.					
12.10	FROM STANGER PROCEED TO B	KZNNRCBC601NS112425 - STANGER TO BLYTHEDALE BEACH FROM STANGER TAXI RANK TURN LEFT INTO BALCOMB STREET, RIGHT INTO GLEDOW MILL ROAD TURN LEFT INTO R102 TURN RIGHT INTO R74 PROCEED TO BLYTHEDALE BEACH TO DROP OFF AND PICK UP PASSENGERS AND RETURN TO STANGER TAXI RANK ON THE SAMEROUTE.				
12.11	FROM STANGE	KZNNRCBC601NS112456 - STANGER TO NEWGEELERLAND FROM STANGER TAXI RANK LEFT BALCOMB STREET, TURN RIGHT TO GLEDOW MILL ROAD TURN RIGHT TO R102 TURN RIGHT INTO NEW GEELERLAND AND DROP OFF AND PICK UP PASSENGERS AND RETURN TO STANGER TYAXI RANK ON THE SAME ROUTE.				

2		transport Department:	GAZETTE LGKZNG35-2023-NOV
4		Transport Province of KwaZulu-Natal	REGION: ALL
12.12	FROM STANGER MAHATMA GANI INTO SHAKAVIL	IS112487 - STANGER TO SHAKAVILLE R TAXI RANK TURN LEFT TO BALCOMB STR DI ROAD TURN RIGHT INTO CATO STREET J E STREET LEFT TO SCHOOL STREET LEFT	EET TURN LEFT INTO GLEDOW MILL RAOD TURN RIGHT INTO KING SHAKA, TURN LEFT INT ALONG SHAKAVILLE, DROP OFF PASSENGER AND PICK UP TURN LEFT TO BAUHINIA RIGHT T TO MOIMA RIGHT TO MAFAVUKE, RIGHT TO NOBAMBA RIGHT TO MFECANE AND DROP
12.13	KZNNRCBC601N FROM STANGER		ER TAXI RANK ON THE SAME ROUTE. T LEFT INTO GLEDMILL ROAD, TURN RIGHT INTO KING SHAKA PROCEED INTO DOESBURG IP PASSENGERS AND RETURN TO STANGER TAXI RANK ON THE SAME ROUTE.
12.14	KZNNRCBC601N FROM STANGER DOESBURGH R	IS112549 - STANGER TO DORINGKOP R TAXI RANK RIGHT INTO BALCOMB STREE	T LEFT INTO GLEDOMILL ROAD, TURN RIGHT INTO KING SHAKA ROAD PROCEED ALONG A PASS EMPUMELELO CLINIC LEFT INTO DORINGKOP DROP AND PICK UP PASSENGERS
12.15	FROM STANGER GROUTVILLE CL	INIC PASS ALDENVILLE PRIMARY SCHOOL	IILL ROAD, TURN RIGHT INTO R102 PROCEED ALONG R102,, TURN LEFT AND PASS PASS THE CHARLOTEDALE RAILWAY STATION, TURN LEFT TO CHARLOTEDALE INFORMA URN TO STANGER TAXI RANK ON THE SAME ROUTE.
12.16	FROM STANGER RIGHT TO R102	PASSING CRANBROOK ROAD PROCEED AL	LEFT TO CHIEF ALBERT STREET PROCEED PASSING STANGER POLICE STATION, TURN ONG CRANBOOK ROAD AND PASS ZILUNGISELE PRIOMARY SCHOOL AND MGIGIMBE DK PICK AND DROP PASSENGERS AND RETURN TO STANGER TAXI RANK ON THE SAME
12.17	FROM STANGER NOKUKHANYA L		REET AND LEFT TO ALBERT LUTHULI STREET JOIN R102 PROCEED AND TURN RIGHT TO TURN LEFT AT THE T JUNCTION PASS THE GRAVE YARD AT MELANDA TO DROP OF AND ANK ON THE SAME ROUTE.
12.18	FROM STANGER STRAIGHT UNTI FREEWAY, TUR	L YOU JOIN N2 SOUTH FREEWAY PROCEED	N, RIGHT TO GLEDOW MILL ROAD, LEFT TO R102 TURN RIGHT TO JOIN R74 PROCEED D AND TURN TO THE FIRST LEFT TURN OFF, TURN RIGHT TO D226 AND CROSS OVER N2 IG B&B TO ETHEMBENI TWO DROP OFF AND PICK UP PASSENGERS AND RETURN TO
12.19	FROM STANGER	RIGHT TO JOIN R102 TURN LEFT TINLEY MA	TURN LEFT INTO CHIEF ALBERT LUTHULI STREET PROCEED PASSING STANGER POLICE ANOR ROAD PASS UNDERNEATH THE BRIDGE PROCEED STRAIGHT TO TINLEY MANOR RETURN TO STANGER TAXI RANK ON THE SAME ROUTE.
12.20	FROM STANGER	T TO R34 TURN RIGHT TO UNNAMED ROAL	EET TURN RIGHT TO GLEDOW MILL TURN LEFT TO R102 NORTH, PROCEED STRAIGHT D AFTER MAXWELL TURN RIGHT TO COMMERCIAL ROAD AND TURN RIGHT INTO S AND RETURN TO STANGER TAXI RANK ON THE SAME ROUTE.
12.21	FROM STANGER JOIN N2 NORTH	FREEWAY PASS MTHUNZINI TOLL PLAZA, I	T TURN RIGHT INTO GLEDOW MILL ROAD LEFT INTO R102 RIGHT INTO R74 PROCEED TO PROCEED UNTIL TURN RIGHT TO JOIN TO JOIN R618 TURN LEFT TO INYATHI ROAD AND D PICK UP RETURN TO STANGER TAXI RANK ON THE SAME ROUTE.
12.22	FROM STANGER INTO R74 PASS TURN LEFT TO	STANGER KEARSENEY, DROP OFF PASSEN	NDUBE IREET TURN LEFT TO GLEDOW MILL TURN RIGHT INTO KING SHAKA STREET TURN LEFT NGERS PASS KWANYONGO SPAZA SHOP AT MADUNDUBE AND DROP OF PASSENGERS E TO EMKHAMBINI STOP AT MADUNDUBE, DROP OFF AND PICK UP AT RETURN TO
12.23	FROM STANGER DOESBURG RO	AD TURN LEFT TO SANSOSI PICK UP AND D	JRN LEFT TO GLEDOW MILL ROAD, TURN RIGHT TO KING SHAKA ROAD PROCEED ALONG ROP OFF PASSENGERS AND RETURN TO STANGER TAXI RANK ON THE SAME ROUTE.
12.24	FROM STANGER	IS112921 - STANGER TO DRIEFONTEIN R TAXI RANK, RIGHT BALCOMBE STREET, T RIGHT TO R102 PROCEED ALONG R102, TL NGERS AND RETURN TO STANGER TAXI R/	URN LEFT TO CHIEF ALBERT LUTHULI STREET PROCEED PASSING STANGER POLICE JRN RIGHT ON COMPENSATION ROAD PROCEED TO DRIEFONTEIN TAXI RANK DROP AND ANK ON THE SAME ROUTE.
12.25	FROM STANGER ALONG R102 TU	RN LEFT SALT ROCK ROAD AND CROSSOV RS PASSING CBD TO BP GARAGE TO SHEF	EET TURN RIGHT TO GLEDOW MILL ROAD PROCEED AND TURN RIGHT TO JOIN R102 /ER N2 FREEWAY INTO SHEFIELD BEACH ROAD PROCEED SHEFIELD BEACH ROAD DROP /IELD BEACH DROP OFF AND PICK UP PASSENGERS AND RETURN TO STANGER TAXI RAN
12.26	FROM STANGER R74, PROCEED		IREET TURN LEFT INTO GLEDOW MILL ROUTE, RIGHT INTO KING SHAKA STREET LEFT INT TO GREYTOWN TAXI RANK DROP OFF AND PICK UP PASSENGERS RETURN TO STANGER
12.27	FROM STANGER		T TURN LEFT INTO CHIEF ALBERT LUTHULI PROCEED PASSING STANGER POLICE STATIO P DROP OFF AND PICK UP PASSENGER AND RETURN TO STANGER TAXI RANK ON THE
12.28	FROM STANGER R102 TURN RIG		TURN LEFT INTO CHIEF ALBERT STREET PASSING STANGER POLICE STATION TURN INT DOL TURN LEFT PROCEED TO SHOMBELA TOWNSHIP DROP OFF AND PICK UP PASSENGE TE.
12.29	FROM STANGER R102 TURN RIG	IS113169 - STANGER TO NKOBONGO R TAXI RANK TURN INTO BALCOMB STREET HT INTO CEMETERY ROAD PROCEED TO NI "HE SAME ROUTE.	TURN LEFT INTO CHIEF ALBERT STREET PASSING STANGER POLICE STATION TURN INT KOBONGO TOWNSHIP DROP OFF AND PICK UP PASSENGER AND RETURN TO STQANGER
12.30	KZNNRCBC601N FROM STANGER R102 INTO SHAR	IS113200 - STANGER TO SHAKASKRAAL (NH R TAXI RANK TURN INTO BALCOMB STREET	KOBONGO) I TURN LEFT INTO CHIEF ALBERT STREET PASSING STANGER POLICE STATION TURN INT ROAD PROCEED TO NKOBONGO TOWNSHIP DROP OFF AND PICK UP PASSENGER AND





KZNNRCBC601NS113231 - STANGER TO GROUTVILLE FROM STANGER TAXI RANK TURN INTO BALCOMB STREET TURN LEFT INTO CHIEF ALBERT STREET PASSING STANGER POLICE STATIONTURN RIGHT TO JOIN R102 PASSING NONHLEVU HIGH SCHOOL AT GROUTVILLE DROP OFF AND PICK UP PASSENGER AND TURN RIGHT TO D393 AT GROUTVILLE DROP OFF AND PICK UP PASSENGERS AND RETURN TO STANGER TAXI RANK ON THE SAME ROUTE.
 KZNNRCBC601NS113417 - STANGER TO NYATHIKAZI FROM STANGER TAXI RANK TURN INTO BALCOMB STREET TURN RIGHT GELDOW MILL ROAD, TURN LEFT INTO R102, TURN LEFT TO DARNALL ROAD, TURN LEFT AND PROCEED NYATHIKAZI PROCEED TO NYATHIKAZI DROP OFF AND PICK UP PASSENGER AND RETURN TO STANGER TAXI RANK ON THE SAME ROUTE
KZNNRCBC601NS113479 - STANGER TO HLOMENDLINI. FROM STANGER TAXI RANK TURN LEFT INTO BALCOMB STREET TURN RIGHT INTO GLEDOW MILL ROAD, TURN LEFT INTO R102 PROCEED, TURN LEFT BDWOOD ROAD PASS BP GARAGE PROCEED HLOMENDLINI TOWNSHIP DROP OF AND PICK UP PASSENGERS AND RETURN TO STANGER TAXI RANK ON THE SAME ROUTE.

		transport Department: Transport Province of KwaZulu-Natal		GAZETTE LGKZNG35-2023-NOV REGION: ALL	
1)	Application Num	ber: APP0166195	2)	Gazette Number: LGKZNG35-2023-NOV	
3)	Applicant: SN NI ID NO. 85032856	DLOVU	4)	Applicant Address: P O BOX 4555 KWADUKUZA	
5)	Existing Licence ID NO. NOT APP	Holder: NOT APPLICABLE LICABLE	6)	4450 Existing Licence Holder Address: NOT APPLICABLE	
7)	Type of applicat	ion: NEW OPERATING LICENCE	8)	Operating Licence Number: NOTAVAILABLE	
9)	Vehicle Type: M	NIBUS	10)	1 X 15 (SEATED) + 0 (STANDING)	
11)	Region: ILEMBE				
12.1	FROM STANGER GLEDOWMILL RO PASS MTUNZINI, PROCEED AND 1	DAD, TURN LEFT INTO R102 PASSING MANDINI ,GINGINDLO PASS EMPANGENI USING R102 JOIN N2 TO MTUBATUBA P	OVU AND ASS HLU DROP OI	EET, TURN LEFT INTO BALCOMB STREET, TURN RIGHT INTO TURN LEFT INTO R66, TURN RIGHT INTO R102 TO MTHUNZINI, IHLUWE, PASS MKHUZE, TURN RIGHT INTO P522/1 PASS JOZINI FF PASSENGERS PROCEED AND JOIN R22, PROCEED UNTIL ASSENGERS AND BACK TO STANGER TAXI RANK)	
12.2	FROM STANGER ROAD, TURN RIC SHAKASKRAAL F SIZANI SCHOOL, PROCEED AND 1 PICK UP PASSEN CALTEX GARAGI TO STANGER TA PASS UMHLALI F	SHT INTO R102 PASS NTSHAWINI, MELLVILLE, GROUTVILLE KAILWAY STATION (PICK AND DROP) PROCEED AND TURN PASS SHELL GARAGE, PASS SALT ROCK HOTEL, JOIN DOI TURN RIGHT INTO COMPENSATION BEACH BOULEVARD RC IGERS), RETURN USING COMPENSATION BEACH ROAD, TI E PROCEED TO A TRAFFIC CIRCLE AND TURN LEFT INTO B XI RANK USING BALLITO DRIVE TURN LEFT TO JOIN N2 PR	START I LEFT IN PHIN CF AD PRO URN LEF ALLITO E OCEED	RN LEFT INTO BALCOMB STREET, TURN RIGHT INTO GLEDOWMILL PICKING UP AND DROPPING OFF AT ETETE PROCEED TO ITO SALT ROCK ROAD CROSS N2 FREEWAY PROCEED PASS RESCENT ROAD, JOIN OCEAN DRIVE, JOIN DOLPHIN CRESCENT CEED AND TURN INTO TAXI STOP NEXT TO SPAR (DROP OFF AND T TO JOIN HAWKINS ROAD, LEFT INTO BALLITO DRIVE PASS RUSINESS PARK (DROP OFF AND PICK UP PASSENGERS) RETURN 'URN LEFT TO JOIN SALT ROCK ROAD, TURN RIGHT TO JOIN R102 JTHULI STREET, TURN RIGHT INTO BALCOMB STREET AND TURN	
12.3	FROM STANGER STREET, TURN F AND PROCEED V LEFT TO BHAMB RANK (DROP OF	RIGHT INTO MAHTMA GHANDI STREET WHICH BECOMES AL VITH R74 PROCEED AND TURN LEFT INTO R33 PROCEED P ATHA ROAD WHICH BECOMES DR CHOTA MOTALA ROAD B F AND PICK UP PASSENGERS TO STANGER TAXI RANK USI	BERT LU ASSING	ET, TURN RIGHT INTO BALCOMB STREET, TURN LEFT INTO CATO JTHULI STREET, JOIN R74, PASS MAPHUMULO, PASS KRANSKOP SEVEN OAK, PASS NEW HANOVER PROCEED WITH R33 AND TURN G CHURCH STREET TURN LEFT TO PIETERMARITZBURG TAXI SAME ROUTE).	
12.4	FROM STANGER	DAD, TURN LEFT INTO R102 TURN LEFT INTO D159 CROSS	RAILWAY	EET, TURN LEFT INTO BALCOMB STREET, TURN RIGHT INTO / BRIDGE (PICK AND DROP PASSENGERS) PROCEED AND TURN ASSENGERS AT THE CORNER OF NALLAH AND SAMARDEE ROAD	
12.5	22027Q2209QU1	0191818 - STANGER TO MANDENI.			
	ROAD, TURN LEF PROCEED AND 1	T TO JOIN R102 PROCEED PASSING NEWGEUDELAND, DA	RNAL, ZI SET OF	RN LEFT INTO BALCOMB STREET, TURN RIGHT INTO GLEDOWMILL NKWAZI, FORT PEARSON TUGELA, TURN LEFT TO JOIN D258 ROBOTS, PROCEED AND TURN LEFT INTO MANDENI TAXI RANK, NG THE SAME ROUTE.	
12.6	22027Q220HJ001	97122 - STANGER TO BALLITO BAY.			
	FROM STANGER TAXI RANK AT THE CORNER OF CATO AND BALCOMB STREET, TURN LEFT INTO BALCOMB STREET, TURN RIGHT INTO GLEDOWMILL ROAD, TURN RIGHT INTO R102 PASS NTSHAWINI, MELLVILLE, GROUTVILLE START PICKING UP AND DROPPING OFF AT ETETE PROCEED TO SHAKASKRAAL RAILWAY STATION (PICK AND DROP) PROCEED AND TURN LEFT INTO SALT ROCK ROAD CROSS N2 FREEWAY PROCEED PASS SIZANI SCHOOL, PASS SHELL GARAGE, PASS SALT ROCK HOTEL, JOIN DOLPHIN CRESCENT ROAD, JOIN OCEAN DRIVE, JOIN DOLPHIN CRESCENT PROCEED AND TURN RIGHT INTO COMPENSATION BEACH BOULEVARD ROAD PROCEED AND TURN INTO TAXI STOP NEXT TO SPAR (DROP OFF AND PICK UP PASSENGERS), RETURN USING COMPENSATION BEACH ROAD, TURN LEFT TO JOIN HAWKINS ROAD, LEFT INTO BALLITO DRIVE PASS CALTEX GARAGE PROCEED TO A TRAFFIC CIRCLE AND TURN LEFT INTO BALLITO DRIVE PASS PARK (DROP OFF AND DICK UP PASSENGERS), RETURN TO STANGER TAXI RANK USING BALLITO DRIVE TURN LEFT TO JOIN N2 PROCEED TURN LEFT TO JOIN SALT ROCK ROAD, TURN RIGHT TO JOIN R102 PASS UMHLALI POLICE STATION, PASS STANGER POLICE STATION JOIN ALBERT LUTHULI STREET, TURN RIGHT INTO BALCOMB STREET AND TURN LEFT INTO STANGER TAXI RANK (DROP OFF AND PICK UP PASSENGERS).				
12.7	FROM STANGER STATION JOIN R	S112332 - STANGER TO NTSHAWINI TAXI RANK TURN RIGHT TO BALCOMB STREET TURN LEF'I 102 TURN RIGHT AT GLEDOW CROSSING AND TURN RIGHT RS AND RETURN TO STANGER TAXI RANK ON THE SAME.	INTO C INTO N	HIEF ALBERT STREET PROCEED STANGER PASSING POLICE ISHAWINI AREA THEN LEFT AT MAGANGA COTTAGE TO DROP AND	
12.8	FROM STANGER	KZNNRCBC601NS112363 - STANGER TO THEMBENI ONE FROM STANGER TAXI RANK TURN LEFT TO BALCOMB STREET TURN RIGHT TO R102, TURN LEFT BEFORE PASSING GROUTVILLE HIGH SCHOOL THEN INTO D226 AT THEMBENI ONE (MJOSTY STOP) TO DROP OFF AND PICK UP PASSENGERS AND RETURN TO STANGER TAXI RANK ON THE SAME			
12.9	KZNNRCBC601NS112394 - STANGER TO GLEDOW MILL FROM STANGER TAXI RANK TURN LEFT TO BALCOMB STREET TURN RIGHT INTO GLEDOW MILL ROAD CROSS R102 THEN PROCEED ALONG GLEDOW MILL ROAD PASSING GLEDOW SUGAR MILL DROP OFF PASSENGERS TO GLEDOW MINI MARKET AND DROP OFF AND PICK UP PASSENGERS PROCEED TO GLEDOW MILL MINI MARKET AND DROP OFF AND PICK UP PASSENGERS AND RETURN TO STANGER TAXI RANK IN THE SAME ROUTE.				
12.10	FROM STANGER	S112425 - STANGER TO BLYTHEDALE BEACH TAXI RANK TURN LEFT INTO BALCOMB STREET, RIGHT IN YTHEDALE BEACH TO DROP OFF AND PICK UP PASSENGE		OW MILL ROAD TURN LEFT INTO R102 TURN RIGHT INTO R74 RETURN TO STANGER TAXI RANK ON THE SAMEROUTE.	
12.11	FROM STANGER	S112456 - STANGER TO NEWGEELERLAND TAXI RANK LEFT BALCOMB STREET, TURN RIGHT TO GLEI ID DROP OFF AND PICK UP PASSENGERS AND RETURN TO			

		transport Department: Transport	GAZETTE LGKZNG35-2023-NOV
	AUTORIAL SAUTE	Province of KwaZulu-Natal	REGION: ALL
2.12	FROM STANGER MAHATMA GANE	I ROAD TURN RIGHT INTO CATO STREET ALON	TURN LEFT INTO GLEDOW MILL RAOD TURN RIGHT INTO KING SHAKA, TURN LEFT INTO IG SHAKAVILLE, DROP OFF PASSENGER AND PICK UP TURN LEFT TO BAUHINIA RIGHT MDIMA RIGHT TO MAFAVUKE, RIGHT TO NOBAMBA RIGHT TO MFECANE AND DROP XXI RANK ON THE SAME ROUTE.
2.13	FROM STANGER		FT INTO GLEDMILL ROAD, TURN RIGHT INTO KING SHAKA PROCEED INTO DOESBURG SSENGERS AND RETURN TO STANGER TAXI RANK ON THE SAME ROUTE.
2.14	FROM STANGER DOESBURGH RC	S112549 - STANGER TO DORINGKOP TAXI RANK RIGHT INTO BALCOMB STREET LE)AD, TURN LEFT TO P10 PASS SHAKAMBULA P/ N TO STANGER TAXI RANK ON THE SAME ROUT	FT INTO GLEDOMILL ROAD, TURN RIGHT INTO KING SHAKA ROAD PROCEED ALONG ASS EMPUMELELO CLINIC LEFT INTO DORINGKOP DROP AND PICK UP PASSENGERS TE.
2.15	FROM STANGER GROUTVILLE CL	INIC PASS ALDENVILLE PRIMARY SCHOOL PAS	ROAD, TURN RIGHT INTO R102 PROCEED ALONG R102., TURN LEFT AND PASS S THE CHARLOTEDALE RAILWAY STATION, TURN LEFT TO CHARLOTEDALE INFORMAL TO STANGER TAXI RANK ON THE SAME ROUTE.
2.16	FROM STANGER RIGHT TO R102	PASSING CRANBROOK ROAD PROCEED ALONG	TO CHIEF ALBERT STREET PROCEED PASSING STANGER POLICE STATION, TURN 3 CRANBOOK ROAD AND PASS ZILUNGISELE PRIOMARY SCHOOL AND MGIGIMBE CK AND DROP PASSENGERS AND RETURN TO STANGER TAXI RANK ON THE SAME
2.17	FROM STANGER NOKUKHANYA L		T AND LEFT TO ALBERT LUTHULI STREET JOIN R102 PROCEED AND TURN RIGHT TO N LEFT AT THE T JUNCTION PASS THE GRAVE YARD AT MELANDA TO DROP OF AND ON THE SAME ROUTE.
2.18	FROM STANGER STRAIGHT UNTIL FREEWAY, TURN	YOU JOIN N2 SOUTH FREEWAY PROCEED AN	IGHT TO GLEDOW MILL ROAD, LEFT TO R102 TURN RIGHT TO JOIN R74 PROCEED D TURN TO THE FIRST LEFT TURN OFF, TURN RIGHT TO D226 AND CROSS OVER N2 &B TO ETHEMBENI TWO DROP OFF AND PICK UP PASSENGERS AND RETURN TO
2.19	FROM STANGER STATION TURN	RIGHT TO JOIN R102 TURN LEFT TINLEY MANO	N LEFT INTO CHIEF ALBERT LUTHULI STREET PROCEED PASSING STANGER POLICE R ROAD PASS UNDERNEATH THE BRIDGE PROCEED STRAIGHT TO TINLEY MANOR JRN TO STANGER TAXI RANK ON THE SAME ROUTE.
2.20	FROM STANGER	T TO R34 TURN RIGHT TO UNNAMED ROAD AF	TURN RIGHT TO GLEDOW MILL TURN LEFT TO R102 NORTH, PROCEED STRAIGHT TER MAXWELL TURN RIGHT TO COMMERCIAL ROAD AND TURN RIGHT INTO D RETURN TO STANGER TAXI RANK ON THE SAME ROUTE.
2.21	FROM STANGER JOIN N2 NORTH	FREEWAY PASS MTHUNZINI TOLL PLAZA, PRO	RN RIGHT INTO GLEDOW MILL ROAD LEFT INTO R102 RIGHT INTO R74 PROCEED TO CEED UNTIL TURN RIGHT TO JOIN TO JOIN R618 TURN LEFT TO INYATHI ROAD AND XK UP RETURN TO STANGER TAXI RANK ON THE SAME ROUTE.
2.22	FROM STANGER INTO R74 PASS TURN LEFT TO C	STANGER KEARSENEY, DROP OFF PASSENGE	3E IT TURN LEFT TO GLEDOW MILL TURN RIGHT INTO KING SHAKA STREET TURN LEFT RS PASS KWANYONGO SPAZA SHOP AT MADUNDUBE AND DROP OF PASSENGERS EMKHAMBINI STOP AT MADUNDUBE, DROP OFF AND PICK UP AT RETURN TO
2.23	FROM STANGER		LEFT TO GLEDOW MILL ROAD, TURN RIGHT TO KING SHAKA ROAD PROCEED ALONG 9 OFF PASSENGERS AND RETURN TO STANGER TAXI RANK ON THE SAME ROUTE.
2.24	FROM STANGER STATION, TURN		LEFT TO CHIEF ALBERT LUTHULI STREET PROCEED PASSING STANGER POLICE RIGHT ON COMPENSATION ROAD PROCEED TO DRIEFONTEIN TAXI RANK DROP AND ON THE SAME ROUTE.
2.25	FROM STANGER ALONG R102 TU	RN LEFT SALT ROCK ROAD AND CROSSOVER I RS PASSING CBD TO BP GARAGE TO SHEFIEL	TURN RIGHT TO GLEDOW MILL ROAD PROCEED AND TURN RIGHT TO JOIN R102 v2 FREEWAY INTO SHEFIELD BEACH ROAD PROCEED SHEFIELD BEACH ROAD DROP v BEACH DROP OFF AND PICK UP PASSENGERS AND RETURN TO STANGER TAXI RANK
2.26	FROM STANGER R74, PROCEED		T TURN LEFT INTO GLEDOW MILL ROUTE, RIGHT INTO KING SHAKA STREET LEFT INTO REYTOWN TAXI RANK DROP OFF AND PICK UP PASSENGERS RETURN TO STANGER
2.27	KZNNRCBC601N FROM STANGER	S113076 - STANGER TO TETE TAXI RANK TURN INTO BALCOMB STREET TU	RN LEFT INTO CHIEF ALBERT LUTHULI PROCEED PASSING STANGER POLICE STATION OP OFF AND PICK UP PASSENGER AND RETURN TO STANGER TAXI RANK ON THE
2.28	KZNNRCBC601N FROM STANGER R102 TURN RIGH		RN LEFT INTO CHIEF ALBERT STREET PASSING STANGER POLICE STATION TURN INTO TURN LEFT PROCEED TO SHOMBELA TOWNSHIP DROP OFF AND PICK UP PASSENGER
2.29	KZNNRCBC601N FROM STANGER R102 TURN RIGH	S113169 - STANGER TO NKOBONGO TAXI RANK TURN INTO BALCOMB STREET TUF	RN LEFT INTO CHIEF ALBERT STREET PASSING STANGER POLICE STATION TURN INTO ONGO TOWNSHIP DROP OFF AND PICK UP PASSENGER AND RETURN TO STQANGER
2.30	KZNNRCBC601N FROM STANGER	S113200 - STANGER TO SHAKASKRAAL (NKOB TAXI RANK TURN INTO BALCOMB STREET TU	ONGO) RN LEFT INTO CHIEF ALBERT STREET PASSING STANGER POLICE STATION TURN INTO AD PROCEED TO NKOBONGO TOWNSHIP DROP OFF AND PICK UP PASSENGER AND



transport Department: Transport Province of KwaZulu-Natal



LGKZNG35-2023-NOV

12.31	KZNNRCBC601NS113231 - STANGER TO GROUTVILLE FROM STANGER TAXI RANK TURN INTO BALCOMB STREET TURN LEFT INTO CHIEF ALBERT STREET PASSING STANGER POLICE STATIONTURN RIGHT TO JOIN R102 PASSING NONHLEVU HIGH SCHOOL AT GROUTVILLE DROP OFF AND PICK UP PASSENGER AND TURN RIGHT TO D393 AT GROUTVILLE DROP OFF AND PICK UP PASSENGERS AND RETURN TO STANGER TAXI RANK ON THE SAME ROUTE.
12.32	KZNNRCBC601NS113417 - STANGER TO NYATHIKAZI FROM STANGER TAXI RANK TURN INTO BALCOMB STREET TURN RIGHT GELDOW MILL ROAD, TURN LEFT INTO R102, TURN LEFT TO DARNALL ROAD, TURN LEFT AND PROCEED NYATHIKAZI PROCEED TO NYATHIKAZI DROP OFF AND PICK UP PASSENGER AND RETURN TO STANGER TAXI RANK ON THE SAME ROUTE
12.33	KZNNRCBC601NS113479 - STANGER TO HLOMENDLINI. FROM STANGER TAXI RANK TURN LEFT INTO BALCOMB STREET TURN RIGHT INTO GLEDOW MILL ROAD, TURN LEFT INTO R102 PROCEED, TURN LEFT BDWOOD ROAD PASS BP GARAGE PROCEED HLOMENDLINI TOWNSHIP DROP OF AND PICK UP PASSENGERS AND RETURN TO STANGER TAXI RANK ON THE SAME ROUTE.

		transport Department: Transport Province of KwaZulu-Natal		GAZETTE LGKZNG35-2023-NOV REGION: ALL		
1) 3)	Applicant: SN N ID NO. 8503285		2) 4)	Gazette Number: LGKZNG35-2023-NOV Applicant Address: P O BOX 4555 KWADUKUZA		
5)	Existing Licenc ID NO. NOT APP	e Holder: NOT APPLICABLE PLICABLE	6)	4450 Existing Licence Holder Address: NOT APPLICABLE		
7)	Type of applica	tion: NEW OPERATING LICENCE	8)	Operating Licence Number: NOTAVAILABLE		
9)	Vehicle Type: N	IINIBUS	10)	1 X 15 (SEATED) + 0 (STANDING)		
11)	Region: ILEMBE					
12.1	FROM STANGER GLEDOWMILL R PASS MTUNZIN PROCEED AND	OAD, TURN LEFT INTO R102 PASSING MANDINI ,GI , PASS EMPANGENI USING R102 JOIN N2 TO MTUB	INGINDLOVU AND ATUBA PASS HLU ENI AND DROP OF	EET, TURN LEFT INTO BALCOMB STREET, TURN RIGHT INTO TURN LEFT INTO R66, TURN RIGHT INTO R102 TO MTHUNZINI, HLUWE, PASS MKHUZE, TURN RIGHT INTO P522/1 PASS JOZINI F PASSENGERS PROCEED AND JOIN R22, PROCEED UNTIL ASSENGERS AND BACK TO STANGER TAXI RANK)		
12.2	FROM STANGEI ROAD, TURN RI SHAKASKRAAL SIZANI SCHOOL PROCEED AND PICK UP PASSE CALTEX GARAG TO STANGER T, PASS UMHLALI	GHT INTO R102 PASS NTSHAWINI, MELL/VILLE, GRC RAILWAY STATION (PICK AND DROP) PROCEED A , PASS SHELL GARAGE, PASS SALT ROCK HOTEL TURN RIGHT INTO COMPENSATION BEACH BOULE NGERS), RETURN USING COMPENSATION BEACH E PROCEED TO A TRAFFIC CIRCLE AND TURN LEF TY RANK USING BALLITO DRIVE TURN LEFT TO JO	DUTVILLE START F IND TURN LEFT IN JOIN DOLPHIN CR VARD ROAD PROO ROAD , TURN LEF TI NTO BALLITO B IN N2 PROCEED T N JOIN ALBERT LU	RN LEFT INTO BALCOMB STREET, TURN RIGHT INTO GLEDOWMILL ICKING UP AND DROPPING OFF AT ETETE PROCEED TO TO SALT ROCK ROAD CROSS N2 FREEWAY PROCEED PASS IESCENT ROAD ,JOIN OCEAN DRIVE, JOIN DOLPHIN CRESCENT SEED AND TURN INTO TAXI STOP NEXT TO SPAR (DROP OFF AND T TO JOIN HAWKINS ROAD, LEFT INTO BALLITO DRIVE PASS USINESS PARK (DROP OFF AND DICK UP PASSENGERS) RETURN URN LEFT TO JOIN SALT ROCK ROAD, TURN RIGHT TO JOIN R102 THULI STREET, TURN RIGHT INTO BALCOMB STREET AND TURN		
12.3		0191820 - STANGER TO PIETERMARITZBURG.				
	STREET, TURN AND PROCEED LEFT TO BHAME	FROM STANGER TAXI RANK RIGHT AT THE CORNER OF CATO AND BALCOMB STREET, TURN RIGHT INTO BALCOMB STREET, TURN LEFT INTO CATO STREET, TURN RIGHT INTO MAHTMA GHANDI STREET WHICH BECOMES ALBERT LUTHULI STREET, JOIN R74, PASS MAPHUMULO, PASS KRANSKOP AND PROCEED WITH R74 PROCEED AND TURN LEFT INTO R33 PROCEED PASSING SEVEN OAK, PASS NEW HANOVER PROCEED WITH R33 AND TURN LEFT TO BHAMBATHA ROAD WHICH BECOMES DR CHOTA MOTALA ROAD BECOMING CHURCH STREET TURN LEFT TO PIETERMARITZBURG TAXI RANK (DROP OFF AND PICK UP PASSENGERS TO STANGER TAXI RANK USING THE SAME ROUTE).				
12.4	FROM STANGE	10191815 - STANGER TO DARNALL R TAXI RANK AT THE CORNER OF CATO STREET AI OAD, TURN LEFT INTO R102 TURN LEFT INTO D155	ND BALCOMB STR	EET, TURN LEFT INTO BALCOMB STREET, TURN RIGHT INTO BRIDGE (PICK AND DROP PASSENGERS) PROCEED AND TURN		
	IN DARNALL.		FF AND PICK UP P	ASSENGERS AT THE CORNER OF NALLAH AND SAMARDEE ROAD		
12.5	22027Q2209QU1	0191818 - STANGER TO MANDENI.				
	ROAD, TURN LE PROCEED AND	FT TO JOIN R102 PROCEED PASSING NEWGEUDEI	LAND, DARNAL, ZII I AT THE SET OF F	RN LEFT INTO BALCOMB STREET, TURN RIGHT INTO GLEDOWMILL NKWAZI, FORT PEARSON TUGELA, TURN LEFT TO JOIN D258 ROBOTS, PROCEED AND TURN LEFT INTO MANDENI TAXI RANK, IG THE SAME ROUTE.		
12.6	22027Q220HJ00	197122 - STANGER TO BALLITO BAY.				
	FROM STANGER TAXI RANK AT THE CORNER OF CATO AND BALCOMB STREET, TURN LEFT INTO BALCOMB STREET, TURN RIGHT INTO GLEDOWMILL ROAD, TURN RIGHT INTO R102 PASS NTSHAWINI, MELLVILLE, GROUTVILLE START PICKING UP AND DROPPING OFF AT ETETE PROCEED TO SHAKASKRAAL RAILWAY STATION (PICK AND DROP) PROCEED AND TURN LEFT INTO SALT ROCK ROAD CROSS N2 FREEWAY PROCEED PASS SIZANI SCHOOL, PASS SHELL GARAGE, PASS SALT ROCK HOTEL, JOIN DOLPHIN CRESCENT ROAD, JOIN OCEAN DRIVE, JOIN DOLPHIN CRESCENT PROCEED AND TURN RIGHT INTO COMPENSATION BEACH BOULEVARD ROAD PROCEED AND TURN INTO TAXI STOP NEXT TO SPAR (DROP OFF AND PICK UP PASSENGERS), RETURN USING COMPENSATION BEACH ROAD, TURN LEFT TO JOIN HAWKINS ROAD, LEFT INTO BALLITO DRIVE PASS CALTEX GARAGE PROCEED TO A TRAFFIC CIRCLE AND TURN LEFT INTO BALLITO BUSINESS PARK (DROP OFF AND DICK UP PASSENGERS), RETURN TO STANGER TAXI RANK USING BALLITO DRIVE TURN LEFT TO JOIN N2 PROCEED TURN LEFT TO JOIN SALT ROCK ROAD, TURN RIGHT TO JOIN R102 PASS UMHLALI POLICE STATION, PASS STANGER POLICE STATION JOIN ALBERT LUTHULI STREET, TURN RIGHT INTO BALCOMB STREET AND TURN LEFT INTO STANGER TAXI RANK (DROP OFF AND PICK UP PASSENGERS).					
12.7	FROM STANGER STATION JOIN F	KZNNRCBC601NS112332 - STANGER TO NTSHAWINI FROM STANGER TAXI RANK TURN RIGHT TO BALCOMB STREET TURN LEFT INTO CHIEF ALBERT STREET PROCEED STANGER PASSING POLICE STATION JOIN R102 TURN RIGHT AT GLEDOW CROSSING AND TURN RIGHT INTO NTSHAWINI AREA THEN LEFT AT MAGANGA COTTAGE TO DROP AND PICK PASSENGERS AND RETURN TO STANGER TAXI RANK ON THE SAME.				
12.8	FROM STANGE			2, TURN LEFT BEFORE PASSING GROUTVILLE HIGH SCHOOL THEN GERS AND RETURN TO STANGER TAXI RANK ON THE SAME		
12.9	FROM STANGER MILL ROAD PAS	KZNNRCBC601NS112394 - STANGER TO GLEDOW MILL FROM STANGER TAXI RANK TURN LEFT TO BALCOMB STREET TURN RIGHT INTO GLEDOW MILL ROAD CROSS R102 THEN PROCEED ALONG GLEDOW MILL ROAD PASSING GLEDOW SUGAR MILL DROP OFF PASSENGERS TO GLEDOW MINI MARKET AND DROP OFF AND PICK UP PASSENGERS PROCEED TO GLEDOW MILL MINI MARKET AND DROP OFF AND PICK UP PASSENGERS AND RETURN TO STANGER TAXI RANK IN THE SAME ROUTE.				
12.10	FROM STANGER	KZNNRCBC601NS112425 - STANGER TO BLYTHEDALE BEACH FROM STANGER TAXI RANK TURN LEFT INTO BALCOMB STREET, RIGHT INTO GLEDOW MILL ROAD TURN LEFT INTO R102 TURN RIGHT INTO R74 PROCEED TO BLYTHEDALE BEACH TO DROP OFF AND PICK UP PASSENGERS AND RETURN TO STANGER TAXI RANK ON THE SAMEROUTE.				
12.11	FROM STANGE	KZNNRCBC601NS112456 - STANGER TO NEWGEELERLAND FROM STANGER TAXI RANK LEFT BALCOMB STREET, TURN RIGHT TO GLEDOW MILL ROAD TURN RIGHT TO R102 TURN RIGHT INTO NEW GEELERLAND AND DROP OFF AND PICK UP PASSENGERS AND RETURN TO STANGER TYAXI RANK ON THE SAME ROUTE.				

2		transport Department:	GAZETTE LGKZNG35-2023-NOV
		Transport Province of KwaZulu Notel	REGION: ALL
	SUR SUR	Province of KwaZulu-Natal	
12.12	FROM STANGER MAHATMA GANI INTO SHAKAVIL	DI ROAD TURN RIGHT INTO CATO STREET A	EET TURN LEFT INTO GLEDOW MILL RAOD TURN RIGHT INTO KING SHAKA, TURN LEFT IN LONG SHAKAVILLE, DROP OFF PASSENGER AND PICK UP TURN LEFT TO BAUHINIA RIGH TO MDIMA RIGHT TO MAFAVUKE, RIGHT TO NOBAMBA RIGHT TO MFECANE AND DROP R TAXI RANK ON THE SAME ROUTE.
12.13	FROM STANGER	IS112518 - STANGER TO LINDELANI R TAXI RANK RIGHT INTO BALCOMB STREET O LINDELANI ROAD DROP OFF AND PICK UI	F LEFT INTO GLEDMILL ROAD, TURN RIGHT INTO KING SHAKA PROCEED INTO DOESBUR P PASSENGERS AND RETURN TO STANGER TAXI RANK ON THE SAME ROUTE.
12.14	FROM STANGER DOESBURGH R		LEFT INTO GLEDOMILL ROAD, TURN RIGHT INTO KING SHAKA ROAD PROCEED ALONG A PASS EMPUMELELO CLINIC LEFT INTO DORINGKOP DROP AND PICK UP PASSENGERS OUTE.
12.15	FROM STANGER GROUTVILLE CL	INIC PASS ALDENVILLE PRIMARY SCHOOL	ILL ROAD, TURN RIGHT INTO R102 PROCEED ALONG R102,, TURN LEFT AND PASS PASS THE CHARLOTEDALE RAILWAY STATION, TURN LEFT TO CHARLOTEDALE INFORM JRN TO STANGER TAXI RANK ON THE SAME ROUTE.
12.16	FROM STANGER RIGHT TO R102	PASSING CRANBROOK ROAD PROCEED AL	EFT TO CHIEF ALBERT STREET PROCEED PASSING STANGER POLICE STATION, TURN ONG CRANBOOK ROAD AND PASS ZILUNGISELE PRIOMARY SCHOOL AND MGIGIMBE IK PICK AND DROP PASSENGERS AND RETURN TO STANGER TAXI RANK ON THE SAME
12.17	FROM STANGER NOKUKHANYA L		REET AND LEFT TO ALBERT LUTHULI STREET JOIN R102 PROCEED AND TURN RIGHT TO TURN LEFT AT THE T JUNCTION PASS THE GRAVE YARD AT MELANDA TO DROP OF AND INK ON THE SAME ROUTE.
12.18	FROM STANGER STRAIGHT UNTI FREEWAY, TUR	L YOU JOIN N2 SOUTH FREEWAY PROCEED	N, RIGHT TO GLEDOW MILL ROAD, LEFT TO R102 TURN RIGHT TO JOIN R74 PROCEED) AND TURN TO THE FIRST LEFT TURN OFF, TURN RIGHT TO D226 AND CROSS OVER N2 G B&B TO ETHEMBENI TWO DROP OFF AND PICK UP PASSENGERS AND RETURN T
12.19	FROM STANGER STATION TURN	RIGHT TO JOIN R102 TURN LEFT TINLEY MA	TURN LEFT INTO CHIEF ALBERT LUTHULI STREET PROCEED PASSING STANGER POLIC INOR ROAD PASS UNDERNEATH THE BRIDGE PROCEED STRAIGHT TO TINLEY MANOR XETURN TO STANGER TAXI RANK ON THE SAME ROUTE.
12.20	FROM STANGER	T TO R34 TURN RIGHT TO UNNAMED ROAD	EET TURN RIGHT TO GLEDOW MILL TURN LEFT TO R102 NORTH, PROCEED STRAIGHT) AFTER MAXWELL TURN RIGHT TO COMMERCIAL ROAD AND TURN RIGHT INTO) AND RETURN TO STANGER TAXI RANK ON THE SAME ROUTE.
12.21	FROM STANGER JOIN N2 NORTH	FREEWAY PASS MTHUNZINI TOLL PLAZA, F	TURN RIGHT INTO GLEDOW MILL ROAD LEFT INTO R102 RIGHT INTO R74 PROCEED TO PROCEED UNTIL TURN RIGHT TO JOIN TO JOIN R618 TURN LEFT TO INYATHI ROAD AND PICK UP RETURN TO STANGER TAXI RANK ON THE SAME ROUTE.
12.22	FROM STANGER INTO R74 PASS TURN LEFT TO	STANGER KEARSENEY, DROP OFF PASSEN	IDUBE REET TURN LEFT TO GLEDOW MILL TURN RIGHT INTO KING SHAKA STREET TURN LEFT IGERS PASS KWANYONGO SPAZA SHOP AT MADUNDUBE AND DROP OF PASSENGERS E TO EMKHAMBINI STOP AT MADUNDUBE, DROP OFF AND PICK UP AT RETURN TO
12.23	FROM STANGER		IRN LEFT TO GLEDOW MILL ROAD, TURN RIGHT TO KING SHAKA ROAD PROCEED ALON ROP OFF PASSENGERS AND RETURN TO STANGER TAXI RANK ON THE SAME ROUTE.
12.24	FROM STANGER		JRN LEFT TO CHIEF ALBERT LUTHULI STREET PROCEED PASSING STANGER POLICE IRN RIGHT ON COMPENSATION ROAD PROCEED TO DRIEFONTEIN TAXI RANK DROP AN INK ON THE SAME ROUTE.
2.25	FROM STANGER ALONG R102 TU	RN LEFT SALT ROCK ROAD AND CROSSOV RS PASSING CBD TO BP GARAGE TO SHEF	EET TURN RIGHT TO GLEDOW MILL ROAD PROCEED AND TURN RIGHT TO JOIN R102 ER N2 FREEWAY INTO SHEFIELD BEACH ROAD PROCEED SHEFIELD BEACH ROAD DRO IELD BEACH DROP OFF AND PICK UP PASSENGERS AND RETURN TO STANGER TAXI RA
2.26	FROM STANGER R74, PROCEED		REET TURN LEFT INTO GLEDOW MILL ROUTE, RIGHT INTO KING SHAKA STREET LEFT IN TO GREYTOWN TAXI RANK DROP OFF AND PICK UP PASSENGERS RETURN TO STANGE
2.27	FROM STANGER		TURN LEFT INTO CHIEF ALBERT LUTHULI PROCEED PASSING STANGER POLICE STATI DROP OFF AND PICK UP PASSENGER AND RETURN TO STANGER TAXI RANK ON THE
2.28	FROM STANGER R102 TURN RIG		TURN LEFT INTO CHIEF ALBERT STREET PASSING STANGER POLICE STATION TURN IN DOL TURN LEFT PROCEED TO SHOMBELA TOWNSHIP DROP OFF AND PICK UP PASSENG TE.
2.29	FROM STANGER R102 TURN RIG	IS113169 - STANGER TO NKOBONGO R TAXI RANK TURN INTO BALCOMB STREET HT INTO CEMETERY ROAD PROCEED TO NK 'HE SAME ROUTE.	TURN LEFT INTO CHIEF ALBERT STREET PASSING STANGER POLICE STATION TURN IN KOBONGO TOWNSHIP DROP OFF AND PICK UP PASSENGER AND RETURN TO STQANGE
2.30	FROM STANGER		OBONGO) TURN LEFT INTO CHIEF ALBERT STREET PASSING STANGER POLICE STATION TURN IN ROAD PROCEED TO NKOBONGO TOWNSHIP DROP OFF AND PICK UP PASSENGER AND





12.31	KZNNRCBC601NS113231 - STANGER TO GROUTVILLE FROM STANGER TAXI RANK TURN INTO BALCOMB STREET TURN LEFT INTO CHIEF ALBERT STREET PASSING STANGER POLICE STATIONTURN RIGHT TO JOIN R102 PASSING NONHLEVU HIGH SCHOOL AT GROUTVILLE DROP OFF AND PICK UP PASSENGER AND TURN RIGHT TO D393 AT GROUTVILLE DROP OFF AND PICK UP PASSENGERS AND RETURN TO STANGER TAXI RANK ON THE SAME ROUTE.
	KZNNRCBC601NS113417 - STANGER TO NYATHIKAZI FROM STANGER TAXI RANK TURN INTO BALCOMB STREET TURN RIGHT GELDOW MILL ROAD, TURN LEFT INTO R102, TURN LEFT TO DARNALL ROAD, TURN LEFT AND PROCEED NYATHIKAZI PROCEED TO NYATHIKAZI DROP OFF AND PICK UP PASSENGER AND RETURN TO STANGER TAXI RANK ON THE SAME ROUTE
	KZNNRCBC601NS113479 - STANGER TO HLOMENDLINI. FROM STANGER TAXI RANK TURN LEFT INTO BALCOMB STREET TURN RIGHT INTO GLEDOW MILL ROAD, TURN LEFT INTO R102 PROCEED, TURN LEFT BDWOOD ROAD PASS BP GARAGE PROCEED HLOMENDLINI TOWNSHIP DROP OF AND PICK UP PASSENGERS AND RETURN TO STANGER TAXI RANK ON THE SAME ROUTE.

		transport Department: Transport Province of KwaZulu-Natal		GAZETTE LGKZNG35-2023-NOV REGION: ALL		
1)	Application Num	ber: APP0166200	2)	Gazette Number: LGKZNG35-2023-NOV		
3)	Applicant: SN NI ID NO. 85032856	DLOVU	4)	Applicant Address: P O BOX 4555 KWADUKUZA		
5)	Existing Licence ID NO. NOT APP	Holder: NOT APPLICABLE LICABLE	6)	4450 Existing Licence Holder Address: NOT APPLICABLE		
7)	Type of applicat	ion: NEW OPERATING LICENCE	8)	Operating Licence Number: NOTAVAILABLE		
9)	Vehicle Type: M	NIBUS	10)	1 X 15 (SEATED) + 0 (STANDING)		
11)	Region: ILEMBE					
12.1	FROM STANGER GLEDOWMILL RO PASS MTUNZINI, PROCEED AND 1	DAD, TURN LEFT INTO R102 PASSING MANDINI ,GINGINDLO PASS EMPANGENI USING R102 JOIN N2 TO MTUBATUBA P	OVU AND ASS HLU DROP OI	EET, TURN LEFT INTO BALCOMB STREET, TURN RIGHT INTO TURN LEFT INTO R66, TURN RIGHT INTO R102 TO MTHUNZINI, IHLUWE, PASS MKHUZE, TURN RIGHT INTO P522/1 PASS JOZINI FF PASSENGERS PROCEED AND JOIN R22, PROCEED UNTIL ASSENGERS AND BACK TO STANGER TAXI RANK)		
12.2	FROM STANGER ROAD, TURN RIC SHAKASKRAAL F SIZANI SCHOOL, PROCEED AND 1 PICK UP PASSEN CALTEX GARAGI TO STANGER TA PASS UMHLALI F	SHT INTO R102 PASS NTSHAWINI, MELLVILLE, GROUTVILLE VAILWAY STATION (PICK AND DROP) PROCEED AND TURN PASS SHELL GARAGE, PASS SALT ROCK HOTEL, JOIN DO TURN RIGHT INTO COMPENSATION BEACH BOULEVARD RC IGERS), RETURN USING COMPENSATION BEACH ROAD, T E PROCEED TO A TRAFFIC CIRCLE AND TURN LEFT INTO B XI RANK USING BALLITO DRIVE TURN LEFT TO JOIN N2 PR	START I LEFT IN PHIN CF AD PRO URN LEF ALLITO E OCEED	RN LEFT INTO BALCOMB STREET, TURN RIGHT INTO GLEDOWMILL PICKING UP AND DROPPING OFF AT ETETE PROCEED TO ITO SALT ROCK ROAD CROSS N2 FREEWAY PROCEED PASS RESCENT ROAD, JOIN OCEAN DRIVE, JOIN DOLPHIN CRESCENT CEED AND TURN INTO TAXI STOP NEXT TO SPAR (DROP OFF AND T TO JOIN HAWKINS ROAD, LEFT INTO BALLITO DRIVE PASS RUSINESS PARK (DROP OFF AND PICK UP PASSENGERS) RETURN 'URN LEFT TO JOIN SALT ROCK ROAD, TURN RIGHT TO JOIN R102 JTHULI STREET, TURN RIGHT INTO BALCOMB STREET AND TURN		
12.3	22027Q22068T10191820 - STANGER TO PIETERMARITZBURG. FROM STANGER TAXI RANK RIGHT AT THE CORNER OF CATO AND BALCOMB STREET, TURN RIGHT INTO BALCOMB STREET, TURN LEFT INTO CATO STREET, TURN RIGHT INTO MAHTMA GHANDI STREET WHICH BECOMES ALBERT LUTHULI STREET, JOIN R74, PASS MAPHUMULO, PASS KRANSKOP AND PROCEED WITH R74 PROCEED AND TURN LEFT INTO R33 PROCEED PASSING SEVEN OAK, PASS NEW HANOVER PROCEED WITH R33 AND TURN LEFT TO BHAMBATHA ROAD WHICH BECOMES DR CHOTA MOTALA ROAD BECOMING CHURCH STREET TURN LEFT TO PIETERMARITZBURG TAXI RANK (DROP OFF AND PICK UP PASSENGERS TO STANGER TAXI RANK USING THE SAME ROUTE).					
12.4	FROM STANGER	DAD, TURN LEFT INTO R102 TURN LEFT INTO D159 CROSS	RAILWAY	EET, TURN LEFT INTO BALCOMB STREET, TURN RIGHT INTO / BRIDGE (PICK AND DROP PASSENGERS) PROCEED AND TURN ASSENGERS AT THE CORNER OF NALLAH AND SAMARDEE ROAD		
12.5	22027Q2209QU1	0191818 - STANGER TO MANDENI.				
	ROAD, TURN LEF PROCEED AND 1	T TO JOIN R102 PROCEED PASSING NEWGEUDELAND, DA	RNAL, ZI SET OF	RN LEFT INTO BALCOMB STREET, TURN RIGHT INTO GLEDOWMILL NKWAZI, FORT PEARSON TUGELA, TURN LEFT TO JOIN D258 ROBOTS, PROCEED AND TURN LEFT INTO MANDENI TAXI RANK, NG THE SAME ROUTE.		
12.6	22027Q220HJ001	97122 - STANGER TO BALLITO BAY.				
	FROM STANGER TAXI RANK AT THE CORNER OF CATO AND BALCOMB STREET, TURN LEFT INTO BALCOMB STREET, TURN RIGHT INTO GLEDOWMILL ROAD, TURN RIGHT INTO R102 PASS NTSHAWINI, MELLVILLE, GROUTVILLE START PICKING UP AND DROPPING OFF AT ETETE PROCEED TO SHAKASKRAAL RAILWAY STATION (PICK AND DROP) PROCEED AND TURN LEFT INTO SALT ROCK ROAD CROSS N2 FREEWAY PROCEED PASS SIZANI SCHOOL, PASS SHELL GARAGE, PASS SALT ROCK HOTEL JOIN DOLPHIN CRESCENT ROAD JOIN OCEAN DRIVE, JOIN DOLPHIN CRESCENT PROCEED AND TURN RIGHT INTO COMPENSATION BEACH BOULEVARD ROAD PROCEED AND TURN INTO TAXI STOP NEXT TO SPAR (DROP OFF AND PICK UP PASSENGERS), RETURN USING COMPENSATION BEACH BOULEVARD ROAD PROCEED AND TURN INTO TAXI STOP NEXT TO SPAR (DROP OFF AND PICK UP PASSENGERS), RETURN USING COMPENSATION BEACH BOULEVARD ROAD PROCEED TO JOIN HAWKINS ROAD, LEFT INTO BALLITO DRIVE PASS CALTEX GARAGE PROCEED TO A TRAFFIC CIRCLE AND TURN LEFT INTO BALLITO BUSINESS PARK (DROP OFF AND PICK UP PASSENGERS) RETURN TO STANGER TAXI RANK USING BALLITO DRIVE TURN LEFT TO JOIN ALBERT LUTHULI STREET , TURN RIGHT INTO BALCOMB STREET AND TURN PASS UMHLALI POLICE STATION, PASS STANGER POLICE STATION JOIN ALBERT LUTHULI STREET , TURN RIGHT INTO BALCOMB STREET AND TURN LEFT INTO STANGER TAXIR RANK (DROP OFF AND PICK UP PASSENGERS).					
12.7	FROM STANGER STATION JOIN R	S112332 - STANGER TO NTSHAWINI TAXI RANK TURN RIGHT TO BALCOMB STREET TURN LEF' 102 TURN RIGHT AT GLEDOW CROSSING AND TURN RIGHT RS AND RETURN TO STANGER TAXI RANK ON THE SAME.	INTO C INTO N	HIEF ALBERT STREET PROCEED STANGER PASSING POLICE ISHAWINI AREA THEN LEFT AT MAGANGA COTTAGE TO DROP AND		
12.8	FROM STANGER	KZNNRCBC601NS112363 - STANGER TO THEMBENI ONE FROM STANGER TAXI RANK TURN LEFT TO BALCOMB STREET TURN RIGHT TO R102, TURN LEFT BEFORE PASSING GROUTVILLE HIGH SCHOOL THEN INTO D226 AT THEMBENI ONE (MJOSTY STOP) TO DROP OFF AND PICK UP PASSENGERS AND RETURN TO STANGER TAXI RANK ON THE SAME				
12.9	KZNNRCBC601NS112394 - STANGER TO GLEDOW MILL FROM STANGER TAXI RANK TURN LEFT TO BALCOMB STREET TURN RIGHT INTO GLEDOW MILL ROAD CROSS R102 THEN PROCEED ALONG GLEDOW MILL ROAD PASSING GLEDOW SUGAR MILL DROP OFF PASSENGERS TO GLEDOW MINI MARKET AND DROP OFF AND PICK UP PASSENGERS PROCEED TO GLEDOW MILL MINI MARKET AND DROP OFF AND PICK UP PASSENGERS AND RETURN TO STANGER TAXI RANK IN THE SAME ROUTE.					
12.10	FROM STANGER	S112425 - STANGER TO BLYTHEDALE BEACH TAXI RANK TURN LEFT INTO BALCOMB STREET, RIGHT IN YTHEDALE BEACH TO DROP OFF AND PICK UP PASSENGE		OW MILL ROAD TURN LEFT INTO R102 TURN RIGHT INTO R74 RETURN TO STANGER TAXI RANK ON THE SAMEROUTE.		
12.11	FROM STANGER	S112456 - STANGER TO NEWGEELERLAND TAXI RANK LEFT BALCOMB STREET, TURN RIGHT TO GLE ID DROP OFF AND PICK UP PASSENGERS AND RETURN TO				

		transport Department: Transport	GAZETTE LGKZNG35-2023-NOV
	AUTORIAL SAUTE	Province of KwaZulu-Natal	REGION: ALL
2.12	FROM STANGER MAHATMA GANE	I ROAD TURN RIGHT INTO CATO STREET ALON	TURN LEFT INTO GLEDOW MILL RAOD TURN RIGHT INTO KING SHAKA, TURN LEFT INTO IG SHAKAVILLE, DROP OFF PASSENGER AND PICK UP TURN LEFT TO BAUHINIA RIGHT MDIMA RIGHT TO MAFAVUKE, RIGHT TO NOBAMBA RIGHT TO MFECANE AND DROP XXI RANK ON THE SAME ROUTE.
2.13	FROM STANGER		FT INTO GLEDMILL ROAD, TURN RIGHT INTO KING SHAKA PROCEED INTO DOESBURG SSENGERS AND RETURN TO STANGER TAXI RANK ON THE SAME ROUTE.
2.14	FROM STANGER DOESBURGH RC	S112549 - STANGER TO DORINGKOP TAXI RANK RIGHT INTO BALCOMB STREET LEI)AD, TURN LEFT TO P10 PASS SHAKAMBULA P/ N TO STANGER TAXI RANK ON THE SAME ROUT	FT INTO GLEDOMILL ROAD, TURN RIGHT INTO KING SHAKA ROAD PROCEED ALONG ASS EMPUMELELO CLINIC LEFT INTO DORINGKOP DROP AND PICK UP PASSENGERS TE.
2.15	FROM STANGER GROUTVILLE CL	INIC PASS ALDENVILLE PRIMARY SCHOOL PAS	ROAD, TURN RIGHT INTO R102 PROCEED ALONG R102., TURN LEFT AND PASS S THE CHARLOTEDALE RAILWAY STATION, TURN LEFT TO CHARLOTEDALE INFORMAL TO STANGER TAXI RANK ON THE SAME ROUTE.
2.16	FROM STANGER RIGHT TO R102	PASSING CRANBROOK ROAD PROCEED ALONO	TO CHIEF ALBERT STREET PROCEED PASSING STANGER POLICE STATION, TURN 3 CRANBOOK ROAD AND PASS ZILUNGISELE PRIOMARY SCHOOL AND MGIGIMBE CK AND DROP PASSENGERS AND RETURN TO STANGER TAXI RANK ON THE SAME
2.17	FROM STANGER NOKUKHANYA L		T AND LEFT TO ALBERT LUTHULI STREET JOIN R102 PROCEED AND TURN RIGHT TO N LEFT AT THE T JUNCTION PASS THE GRAVE YARD AT MELANDA TO DROP OF AND ON THE SAME ROUTE.
2.18	FROM STANGER STRAIGHT UNTIL FREEWAY, TURN	YOU JOIN N2 SOUTH FREEWAY PROCEED AN	IGHT TO GLEDOW MILL ROAD, LEFT TO R102 TURN RIGHT TO JOIN R74 PROCEED D TURN TO THE FIRST LEFT TURN OFF, TURN RIGHT TO D226 AND CROSS OVER N2 &B TO ETHEMBENI TWO DROP OFF AND PICK UP PASSENGERS AND RETURN TO
2.19	FROM STANGER STATION TURN	RIGHT TO JOIN R102 TURN LEFT TINLEY MANOI	N LEFT INTO CHIEF ALBERT LUTHULI STREET PROCEED PASSING STANGER POLICE R ROAD PASS UNDERNEATH THE BRIDGE PROCEED STRAIGHT TO TINLEY MANOR JRN TO STANGER TAXI RANK ON THE SAME ROUTE.
2.20	FROM STANGER	T TO R34 TURN RIGHT TO UNNAMED ROAD AF	TURN RIGHT TO GLEDOW MILL TURN LEFT TO R102 NORTH, PROCEED STRAIGHT TER MAXWELL TURN RIGHT TO COMMERCIAL ROAD AND TURN RIGHT INTO D RETURN TO STANGER TAXI RANK ON THE SAME ROUTE.
2.21	FROM STANGER JOIN N2 NORTH	FREEWAY PASS MTHUNZINI TOLL PLAZA, PRO	RN RIGHT INTO GLEDOW MILL ROAD LEFT INTO R102 RIGHT INTO R74 PROCEED TO CEED UNTIL TURN RIGHT TO JOIN TO JOIN R618 TURN LEFT TO INYATHI ROAD AND XK UP RETURN TO STANGER TAXI RANK ON THE SAME ROUTE.
2.22	FROM STANGER INTO R74 PASS TURN LEFT TO C	STANGER KEARSENEY, DROP OFF PASSENGE	3E IT TURN LEFT TO GLEDOW MILL TURN RIGHT INTO KING SHAKA STREET TURN LEFT RS PASS KWANYONGO SPAZA SHOP AT MADUNDUBE AND DROP OF PASSENGERS EMKHAMBINI STOP AT MADUNDUBE, DROP OFF AND PICK UP AT RETURN TO
2.23	FROM STANGER		LEFT TO GLEDOW MILL ROAD, TURN RIGHT TO KING SHAKA ROAD PROCEED ALONG 9 OFF PASSENGERS AND RETURN TO STANGER TAXI RANK ON THE SAME ROUTE.
2.24	FROM STANGER STATION, TURN		LEFT TO CHIEF ALBERT LUTHULI STREET PROCEED PASSING STANGER POLICE RIGHT ON COMPENSATION ROAD PROCEED TO DRIEFONTEIN TAXI RANK DROP AND ON THE SAME ROUTE.
2.25	FROM STANGER ALONG R102 TU	RN LEFT SALT ROCK ROAD AND CROSSOVER I RS PASSING CBD TO BP GARAGE TO SHEFIELD	TURN RIGHT TO GLEDOW MILL ROAD PROCEED AND TURN RIGHT TO JOIN R102 v2 FREEWAY INTO SHEFIELD BEACH ROAD PROCEED SHEFIELD BEACH ROAD DROP v BEACH DROP OFF AND PICK UP PASSENGERS AND RETURN TO STANGER TAXI RANK
2.26	FROM STANGER R74, PROCEED		T TURN LEFT INTO GLEDOW MILL ROUTE, RIGHT INTO KING SHAKA STREET LEFT INTO REYTOWN TAXI RANK DROP OFF AND PICK UP PASSENGERS RETURN TO STANGER
2.27	KZNNRCBC601N FROM STANGER	S113076 - STANGER TO TETE TAXI RANK TURN INTO BALCOMB STREET TU	RN LEFT INTO CHIEF ALBERT LUTHULI PROCEED PASSING STANGER POLICE STATION OP OFF AND PICK UP PASSENGER AND RETURN TO STANGER TAXI RANK ON THE
2.28	KZNNRCBC601N FROM STANGER R102 TURN RIGH		RN LEFT INTO CHIEF ALBERT STREET PASSING STANGER POLICE STATION TURN INTO TURN LEFT PROCEED TO SHOMBELA TOWNSHIP DROP OFF AND PICK UP PASSENGER
2.29	KZNNRCBC601N FROM STANGER R102 TURN RIGH	S113169 - STANGER TO NKOBONGO TAXI RANK TURN INTO BALCOMB STREET TUF	RN LEFT INTO CHIEF ALBERT STREET PASSING STANGER POLICE STATION TURN INTO ONGO TOWNSHIP DROP OFF AND PICK UP PASSENGER AND RETURN TO STQANGER
2.30	KZNNRCBC601N FROM STANGER	S113200 - STANGER TO SHAKASKRAAL (NKOBO TAXI RANK TURN INTO BALCOMB STREET TUF	ONGO) RN LEFT INTO CHIEF ALBERT STREET PASSING STANGER POLICE STATION TURN INTO AD PROCEED TO NKOBONGO TOWNSHIP DROP OFF AND PICK UP PASSENGER AND



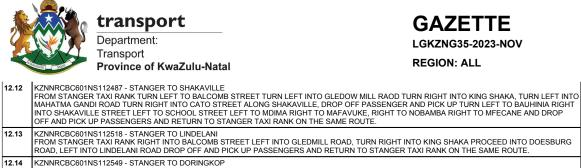
transport Department: Transport

GAZETTE

LGKZNG35-2023-NOV

12.31	KZNNRCBC601NS113231 - STANGER TO GROUTVILLE FROM STANGER TAXI RANK TURN INTO BALCOMB STREET TURN LEFT INTO CHIEF ALBERT STREET PASSING STANGER POLICE STATIONTURN RIGHT TO JOIN R102 PASSING NONHLEVU HIGH SCHOOL AT GROUTVILLE DROP OFF AND PICK UP PASSENGER AND TURN RIGHT TO D393 AT GROUTVILLE DROP OFF AND PICK UP PASSENGERS AND RETURN TO STANGER TAXI RANK ON THE SAME ROUTE.
12.32	KZNNRCBC601NS113417 - STANGER TO NYATHIKAZI FROM STANGER TAXI RANK TURN INTO BALCOMB STREET TURN RIGHT GELDOW MILL ROAD, TURN LEFT INTO R102, TURN LEFT TO DARNALL ROAD, TURN LEFT AND PROCEED NYATHIKAZI PROCEED TO NYATHIKAZI DROP OFF AND PICK UP PASSENGER AND RETURN TO STANGER TAXI RANK ON THE SAME ROUTE
12.33	KZNNRCBC601NS113479 - STANGER TO HLOMENDLINI. FROM STANGER TAXI RANK TURN LEFT INTO BALCOMB STREET TURN RIGHT INTO GLEDOW MILL ROAD, TURN LEFT INTO R102 PROCEED, TURN LEFT BDWOOD ROAD PASS BP GARAGE PROCEED HLOMENDLINI TOWNSHIP DROP OF AND PICK UP PASSENGERS AND RETURN TO STANGER TAXI RANK ON THE SAME ROUTE.

		transport			GAZETTE
2		Department: Transport Province of KwaZulu-Natal			LGKZNG35-2023-NOV REGION: ALL
	State				
1) 3)	Applicant: TN N ID NO. 89091556		2) 4)		Gazette Number: LGKZNG35-2023-NOV Applicant Address: 1029 THEMBENI AREA KWADUKUZA 4450
5)	Existing Licence ID NO. NOT APP	Holder: NOT APPLICABLE	6)		Existing Licence Holder Address: NOT APPLICABLE
7) 9)	Type of applicat Vehicle Type: M	ion: NEW OPERATING LICENCE INIBUS	8) 10		Operating Licence Number: NOTAVAILABLE 1 X 15 (SEATED) + 0 (STANDING)
11)	Region: ILEMBE				
12.1	FROM STANGER GLEDOWMILL R PASS MTUNZINI PROCEED AND	OAD, TURN LEFT INTO R102 PASSING MAN , PASS EMPANGENI USING R102 JOIN N2 TO FURN RIGHT INTO P55/2 PROCEED TO OPH	DINI ,GINGINDLOVU / D MTUBATUBA PASS IONDWENI AND DRO	and ' Hlui P of	EET, TURN LEFT INTO BALCOMB STREET, TURN RIGHT INTO TURN LEFT INTO R66, TURN RIGHT INTO R102 TO MTHUNZINI, HLUWE, PASS MKHUZE, TURN RIGHT INTO P522/1 PASS JOZINI F PASSENGERS PROCEED AND JOIN R22, PROCEED UNTIL ASSENGERS AND BACK TO STANGER TAXI RANK)
12.2	FROM STANGEF ROAD, TURN RIG SHAKASKRAAL SIZANI SCHOOL PROCEED AND PICK UP PASSEI CALTEX GARAG TO STANGER TA PASS UMHLALI	3HT INTO R102 PASS NTSHAWINI, MELLVILI RAILWAY STATION (PICK AND DROP) PROI PASS SHELL GARAGE, PASS SALT ROCK H FURN RIGHT INTO COMPENSATION BEACH VGERS), RETURN USING COMPENSATION E E PROCEED TO A TRAFFIC CIRCLE AND TU XI RANK USING BALLITO DRIVE TURN LEFT	LE, GROUTVILLE STA CEED AND TURN LEF HOTEL, JOIN DOLPHII BOULEVARD ROAD F BEACH ROAD, TURN RN LEFT INTO BALLI T TO JOIN N2 PROCEI STATION JOIN ALBER	RT P T INT N CR PROC LEFT TO BI ED TI	RN LEFT INTO BALCOMB STREET, TURN RIGHT INTO GLEDOWMILL VICKING UP AND DROPPING OFF AT ETETE PROCEED TO TO SALT ROCK ROAD CROSS N2 FREEWAY PROCEED PASS ESECENT ROAD, JOIN OCEAN DRIVE, JOIN DOLPHIN CRESCENT ZEED AND TURN INTO TAXI STOP NEXT TO SPAR (DROP OFF AND T TO JOIN HAWKINS ROAD, LEFT INTO BALLITO DRIVE PASS USINESS PARK (DROP OFF AND PICK UP PASSENGERS) RETURN URN LEFT TO JOIN SALT ROCK ROAD, TURN RIGHT TO JOIN R102 ITHULI STREET, TURN RIGHT INTO BALCOMB STREET AND TURN
12.3	22027Q22068T10	191820 - STANGER TO PIETERMARITZBUR	G.		
	STREET, TURN I AND PROCEED	RIGHT INTO MAHTMA GHANDI STREET WHI WITH R74 PROCEED AND TURN LEFT INTO	CH BECOMES ALBER R33 PROCEED PASSI MOTALA ROAD BECC	t lu Ng S Mino	ET, TURN RIGHT INTO BALCOMB STREET, TURN LEFT INTO CATO ITHULI STREET, JOIN R74, PASS MAPHUMULO, PASS KRANSKOP SEVEN OAK, PASS NEW HANOVER PROCEED WITH R33 AND TURN G CHURCH STREET TURN LEFT TO PIETERMARITZBURG TAXI SAME ROUTE).
12.4	22027Q2206W10	0191815 - STANGER TO DARNALL			
	GLEDOWMILL R	OAD, TURN LEFT INTO R102 TURN LEFT INT	O D159 CROSS RAIL	NAY	EET, TURN LEFT INTO BALCOMB STREET, TURN RIGHT INTO BRIDGE (PICK AND DROP PASSENGERS) PROCEED AND TURN ASSENGERS AT THE CORNER OF NALLAH AND SAMARDEE ROAD
12.5	22027Q2209QU1	0191818 - STANGER TO MANDENI.			
	ROAD, TURN LE PROCEED AND	FT TO JOIN R102 PROCEED PASSING NEW(GEUDELAND, DARNA RN LEFT AT THE SET	_, ZIN OF R	RN LEFT INTO BALCOMB STREET, TURN RIGHT INTO GLEDOWMILL NKWAZI, FORT PEARSON TUGELA, TURN LEFT TO JOIN D258 ROBOTS, PROCEED AND TURN LEFT INTO MANDENI TAXI RANK, NG THE SAME ROUTE.
12.6	22027Q220HJ00	197122 - STANGER TO BALLITO BAY.			
	FROM STANGER TAXI RANK AT THE CORNER OF CATO AND BALCOMB STREET, TURN LEFT INTO BALCOMB STREET, TURN RIGHT INTO GLEDOWMILL ROAD, TURN RIGHT INTO R102 PASS NTSHAWINI, MELLVILLE, GROUTVILLE START PICKING UP AND DROPPING OFF AT ETTE PROCEED TO SHAKASKRAAL RAILWAY STATION (PICK AND DROP) PROCEED AND TURN LEFT INTO SALT ROCK ROAD CROSS N2 FREEWAY PROCEED PASS SIZANI SCHOOL, PASS SHELL GARAGE, PASS SALT ROCK HOTEL, JOIN DOLPHIN CRESCENT ROAD JOIN OCEAN DRIVE, JOIN DOLPHIN CRESCENT PROCEED AND TURN RIGHT INTO COMPENSATION BEACH BOULEVARD ROAD PROCEED AND TURN INTO TAXI STOP NEXT TO SPAR (DROP OFF AND PICK UP PASSENGERS), RETURN USING COMPENSATION BEACH BOULEVARD ROAD, TURN LEFT TO JOIN HAWKINS ROAD, LEFT INTO BALLITO DRIVE PASS CALTEX GARAGE PROCEED TO A TRAFFIC CIRCLE AND TURN LEFT INTO BALLITO BUSINESS PARK (DROP OFF AND PICK UP PASSENGERS), RETURN TO STANGER TAXI RANK USING BALLITO DRIVE TURN LEFT TO JOIN AL BERT LUTHULI STREET, TURN RIGHT INTO BALCOMB STREET AND TURN LEFT INTO STANGER TAXI RANK (DROP OFF AND PICK UP PASSENGERS).				
12.7	FROM STANGER		ND TURN RIGHT INT		HIEF ALBERT STREET PROCEED STANGER PASSING POLICE SHAWINI AREA THEN LEFT AT MAGANGA COTTAGE TO DROP AND
12.8	FROM STANGER	IS112363 - STANGER TO THEMBENI ONE TAXI RANK TURN LEFT TO BALCOMB STRI HEMBENI ONE (MJOSTY STOP) TO DROP OF	EET TURN RIGHT TO	R102 SENG	2, TURN LEFT BEFORE PASSING GROUTVILLE HIGH SCHOOL THEN GERS AND RETURN TO STANGER TAXI RANK ON THE SAME
12.9	FROM STANGER MILL ROAD PAS	SING GLEDOW SUGAR MILL DROP OFF PAS	SENGERS TO GLEDO	DW N	LEDOW MILL ROAD CROSS R102 THEN PROCEED ALONG GLEDOW MINI MARKET AND DROP OFF AND PICK UP PASSENGERS RS AND RETURN TO STANGER TAXI RANK IN THE SAME ROUTE.
12.10	FROM STANGER		REET, RIGHT INTO G		OW MILL ROAD TURN LEFT INTO R102 TURN RIGHT INTO R74 RETURN TO STANGER TAXI RANK ON THE SAMEROUTE.
12.11	FROM STANGEF	S112456 - STANGER TO NEWGEELERLAND R TAXI RANK LEFT BALCOMB STREET, TURN ND DROP OFF AND PICK UP PASSENGERS	NRIGHT TO GLEDOW		L ROAD TURN RIGHT TO R102 TURN RIGHT INTO NEW ER TYAXI RANK ON THE SAME ROUTE.



GAZETTE

LGKZNG35-2023-NOV

	OFF AND PICK UP PASSENGERS AND RETURN TO STANGER TAXI RANK ON THE SAME ROUTE.
12.13	KZNNRCBC601NS112518 - STANGER TO LINDELANI FROM STANGER TAXI RANK RIGHT INTO BALCOMB STREET LEFT INTO GLEDMILL ROAD, TURN RIGHT INTO KING SHAKA PROCEED INTO DOESBURG ROAD, LEFT INTO LINDELANI ROAD DROP OFF AND PICK UP PASSENGERS AND RETURN TO STANGER TAXI RANK ON THE SAME ROUTE.
12.14	KZNNRCBC601NS112549 - STANGER TO DORINGKOP FROM STANGER TAXI RANK RIGHT INTO BALCOMB STREET LEFT INTO GLEDOMILL ROAD, TURN RIGHT INTO KING SHAKA ROAD PROCEED ALONG DOESBURGH ROAD, TURN LEFT TO P10 PASS SHAKAMBULA PASS EMPUMELELO CLINIC LEFT INTO DORINGKOP DROP AND PICK UP PASSENGERS AND RETURN ON TO STANGER TAXI RANK ON THE SAME ROUTE.
12.15	KZNNRCBC601NS112580 - STANGER TO CHARLOTEDALE FROM STANGER TAXI RANK, TURN RIGHT INTO GLEDOW MILL ROAD, TURN RIGHT INTO R102 PROCEED ALONG R102,, TURN LEFT AND PASS GROUTVILLE CLINIC PASS ALDENVILLE PRIMARY SCHOOL PASS THE CHARLOTEDALE RAILWAY STATION, TURN LEFT TO CHARLOTEDALE INFORMAL SETTELMENT, PICK UP AND DROP PASSENGERS AND RETURN TO STANGER TAXI RANK ON THE SAME ROUTE.
12.16	KZNNRCBC601NS112611 - STANGER TO CRANBROOK FROM STANGER TAXI RANK RIGHT TO BALCOMB STREET LEFT TO CHIEF ALBERT STREET PROCEED PASSING STANGER POLICE STATION, TURN RIGHT TO R102 PASSING CRANBROOK ROAD PROCEED ALONG CRANBOOK ROAD AND PASS ZILUNGISELE PRIOMARY SCHOOL AND MGIGIMBE PRIMARY SCHOOL BOTH ON THE LEFT AND AT CRANBROOK PICK AND DROP PASSENGERS AND RETURN TO STANGER TAXI RANK ON THE SAME ROUTE.
12.17	KZNNRCBC601NS112642 - STANGER TO GROUTVILLE FROM STANGER TAXI RANK TURN RIGHT TO BALCOMB STREET AND LEFT TO ALBERT LUTHULI STREET JOIN R102 PROCEED AND TURN RIGHT TO NOKUKHANYA LUTHULI STREET PASS LUTHULI MUSEUM, TURN LEFT AT THE T JUNCTION PASS THE GRAVE YARD AT MELANDA TO DROP OF AND PICK UP PASSENGERS AND RETURN TO STANGER TAXI RANK ON THE SAME ROUTE.
12.18	KZNNRCBC601NS112673 - STANGER TO ETHEMBENI TWO FROM STANGER TAXI RANK TURN LEFT TO BALCOMB TURN, RIGHT TO GLEDOW MILL ROAD, LEFT TO R102 TURN RIGHT TO JOIN R74 PROCEED STRAIGHT UNTIL YOU JOIN N2 SOUTH FREEWAY PROCEED AND TURN TO THE FIRST LEFT TURN OFF, TURN RIGHT TO D226 AND CROSS OVER N2 FREEWAY, TURN TO THE FIRST RIGHT PALM LAND PASSING B&B TO ETHEMBENI TWO DROP OFF AND PICK UP PASSENGERS AND RETURN TO STANGER TAXI RANK ON THE SAME ROUTE
12.19	KZNNRCBC601NS112704 - STANGER TO TINLEY MANOR FROM STANGER TAXI RANK LEFT INTO BALCOMB STREET TURN LEFT INTO CHIEF ALBERT LUTHULI STREET PROCEED PASSING STANGER POLICE STATION TURN RIGHT TO JOIN R102 TURN LEFT TINLEY MANOR ROAD PASS UNDERNEATH THE BRIDGE PROCEED STRAIGHT TO TINLEY MANOR PICK UP AND DROP OFF AND PICK UP PASSENGERS AND RETURN TO STANGER TAXI RANK ON THE SAME ROUTE.
12.20	KZNNRCBC601NS112735 - STANGER TO EMPANGENI FROM STANGER TAXI RANK TURN LEFT TO BALCOMB STREET TURN RIGHT TO GLEDOW MILL TURN LEFT TO R102 NORTH, PROCEED STRAIGHT UNTIL TURN LEFT TO R34 TURR RIGHT TO UNNAMED ROAD AFTER MAXWELL TURN RIGHT TO COMMERCIAL ROAD AND TURN RIGHT INTO EMPANGENI B RANK. DROP OF AND PICK UP PASSENGERS AND RETURN TO STANGER TAXI RANK ON THE SAME ROUTE.
12.21	KZNNRCBC601NS112797 - STANGER TO MTUBATUBA FROM STANGER TAXI RANK LEFT ONTO BALCOMB STREET TURN RIGHT INTO GLEDOW MILL ROAD LEFT INTO R102 RIGHT INTO R74 PROCEED TO JOIN N2 NORTH FREEWAY PASS MTHUNZINI TOLL PLAZA, PROCEED UNTIL TURN RIGHT TO JOIN TO JOIN R618 TURN LEFT TO INYATHI ROAD AND TURN RIGHT INTO MTUBATUBA TAXI RANK, DROP OFF AND PICK UP RETURN TO STANGER TAXI RANK ON THE SAME ROUTE.
12.22	KZNNRCBC601NS112828 - STANGER TO ASHVILLE / MADUNDUBE FROM STANGER TAXI RANK TURN LEFT INTO BELCOMB STREET TURN LEFT TO GLEDOW MILL TURN RIGHT INTO KING SHAKA STREET TURN LEFT INTO R74 PASS STANGER KEARSENEY, DROP OFF PASSENGERS PASS KWANYONGO SPAZA SHOP AT MADUNDUBE AND DROP OF PASSENGERS TURN LEFT TO GLENDALE ROAD PASSING NYASENI STORE TO EMKHAMBINI STOP AT MADUNDUBE, DROP OFF AND PICK UP AT RETURN TO STANGER TAXI RANK ON THE SAME ROUTE.
12.23	KZNNRCBC601NS112890 - STANGER TO SANSOSI FROM STANGER TAXI RANK LEFT TO BALCOMB STREET TURN LEFT TO GLEDOW MILL ROAD, TURN RIGHT TO KING SHAKA ROAD PROCEED ALONG DOESBURG ROAD TURN LEFT TO SANSOSI PICK UP AND DROP OFF PASSENGERS AND RETURN TO STANGER TAXI RANK ON THE SAME ROUTE.
12.24	KZNNRCBC601NS112921 - STANGER TO DRIEFONTEIN FROM STANGER TAXI RANK, RIGHT BALCOMBE STREET, TURN LEFT TO CHIEF ALBERT LUTHULI STREET PROCEED PASSING STANGER POLICE STATION, TURN RIGHT TO R102 PROCEED ALONG R102, TURN RIGHT ON COMPENSATION ROAD PROCEED TO DRIEFONTEIN TAXI RANK DROP AND PICK UP PASSENGERS AND RETURN TO STANGER TAXI RANK ON THE SAME ROUTE.
12.25	KZNNRCBC601NS112952 - STANGER TO SHEFIELD FROM STANGER TAXI RANK TURN LEFT TO BALCOMB STREET TURN RIGHT TO GLEDOW MILL ROAD PROCEED AND TURN RIGHT TO JOIN R102 ALONG R102 TURN LEFT SALT ROCK ROAD AND CROSSOVER N2 FREEWAY INTO SHEFIELD BEACH ROAD PROCEED SHEFIELD BEACH ROAD DROP OFF PASSENGERS PASSING CBD TO BP GARAGE TO SHEFIELD BEACH DROP OFF AND PICK UP PASSENGERS AND RETURN TO STANGER TAXI RANK ON THE SAME ROUTE.
12.26	KZNNRCBC601NS112983 - STANGER TO GREYTOWN FROM STANGER TAXI RANK TURN LEFT INTO BELCOMB STREET TURN LEFT INTO GLEDOW MILL ROUTE, RIGHT INTO KING SHAKA STREET LEFT INTO R74, PROCEED AND TURN LEFT INTO DURBAN STREET INTO GREYTOWN TAXI RANK DROP OFF AND PICK UP PASSENGERS RETURN TO STANGER TAXI RANK ON THE SAME ROUTE.
12.27	KZNNRCBC601NS113076 - STANGER TO TETE FROM STANGER TAXI RANK TURN INTO BALCOMB STREET TURN LEFT INTO CHIEF ALBERT LUTHULI PROCEED PASSING STANGER POLICE STATION TURN RIGHT R102 PROCEED TUR4 RIGHT TETE TOWNSHIP DROP OFF AND PICK UP PASSENGER AND RETURN TO STANGER TAXI RANK ON THE SAME ROUTE.
12.28	KZNNRCBC601NS113138 - STANGER TO SHOMBELA FROM STANGER TAXI RANK TURN INTO BALCOMB STREET TURN LEFT INTO CHIEF ALBERT STREET PASSING STANGER POLICE STATION TURN INTO R102 TURN RIGHT TO ZHLABATHINI PASSING LLOYD SCHOOL TURN LEFT PROCEED TO SHOMBELA TOWNSHIP DROP OFF AND PICK UP PASSENGER AND RETURN TO STANGER TAXI RANK ON THE SAME ROUTE.
12.29	KZNNRCBC601NS113169 - STANGER TO NKOBONGO FROM STANGER TAXI RANK TURN INTO BALCOMB STREET TURN LEFT INTO CHIEF ALBERT STREET PASSING STANGER POLICE STATION TURN INTO R102 TURN RIGHT INTO CEMETERY ROAD PROCEED TO NKOBONGO TOWNSHIP DROP OFF AND PICK UP PASSENGER AND RETURN TO STQANGER TAXI RANK ON THE SAME ROUTE.
12.30	KZNNRCBC601NS113200 - STANGER TO SHAKASKAAL (NKOBONGO) FROM STANGER TAXI RANK TURN INTO BALCOMB STREET TURN LEFT INTO CHIEF ALBERT STREET PASSING STANGER POLICE STATION TURN INTO R102 INTO SHAKASKRAAL CBD TURN RIGHT INTO SCHOOL ROAD PROCEED TO NKOBONGO TOWNSHIP DROP OFF AND PICK UP PASSENGER AND RETURN TO STANGER TAXI RANK ON THE SAME ROUTE.





12.31	KZNNRCBC601NS113231 - STANGER TO GROUTVILLE FROM STANGER TAXI RANK TURN INTO BALCOMB STREET TURN LEFT INTO CHIEF ALBERT STREET PASSING STANGER POLICE STATIONTURN RIGHT TO JOIN R102 PASSING NONHLEVU HIGH SCHOOL AT GROUTVILLE DROP OFF AND PICK UP PASSENGER AND TURN RIGHT TO D393 AT GROUTVILLE DROP OFF AND PICK UP PASSENGERS AND RETURN TO STANGER TAXI RANK ON THE SAME ROUTE.
	KZNNRCBC601NS113417 - STANGER TO NYATHIKAZI FROM STANGER TAXI RANK TURN INTO BALCOMB STREET TURN RIGHT GELDOW MILL ROAD, TURN LEFT INTO R102, TURN LEFT TO DARNALL ROAD, TURN LEFT AND PROCEED NYATHIKAZI PROCEED TO NYATHIKAZI DROP OFF AND PICK UP PASSENGER AND RETURN TO STANGER TAXI RANK ON THE SAME ROUTE
	KZNNRCBC601NS113479 - STANGER TO HLOMENDLINI. FROM STANGER TAXI RANK TURN LEFT INTO BALCOMB STREET TURN RIGHT INTO GLEDOW MILL ROAD, TURN LEFT INTO R102 PROCEED, TURN LEFT BDWOOD ROAD PASS BP GARAGE PROCEED HLOMENDLINI TOWNSHIP DROP OF AND PICK UP PASSENGERS AND RETURN TO STANGER TAXI RANK ON THE SAME ROUTE.

		transport Department: Transport Province of KwaZulu-Natal		GAZETTE LGKZNG35-2023-NOV REGION: ALL
1)	Application Nur	nber: APP0166208	2)	Gazette Number: LGKZNG35-2023-NOV
3)	Applicant: TN N ID NO. 89091556 Association: ST		4)	Applicant Address: 1029 THEMBENI AREA KWADUKUZA 4450
5)	Existing Licence ID NO. NOT APP	e Holder: NOT APPLICABLE PLICABLE	6)	Existing Licence Holder Address: NOT APPLICABLE
7)	Type of applicat	ion: NEW OPERATING LICENCE	8)	Operating Licence Number: NOTAVAILABLE
ý 9)	Vehicle Type: M	INIBUS	10)	1 X 15 (SEATED) + 0 (STANDING)
11)	Region: ILEMBE			
12.1	FROM STANGER GLEDOWMILL R PASS MTUNZINI PROCEED AND	OAD, TURN LEFT INTO R102 PASSING MANDINI ,GIN , PASS EMPANGENI USING R102 JOIN N2 TO MTUBA	IGINDLOVU AND TUBA PASS HLU NI AND DROP OI	EET, TURN LEFT INTO BALCOMB STREET, TURN RIGHT INTO TURN LEFT INTO R66, TURN RIGHT INTO R102 TO MTHUNZINI, IHLUWE, PASS MKHUZE, TURN RIGHT INTO P522/1 PASS JOZINI F PASSENGERS PROCEED AND JOIN R22, PROCEED UNTIL ASSENGERS AND BACK TO STANGER TAXI RANK)
12.2	FROM STANGEF ROAD, TURN RI SIZANI SCHOOL PROCEED AND PICK UP PASSE CALTEX GARAG TO STANGER T/ PASS UMHLALI	GHT INTO R102 PASS NTSHAWINI, MELLVILLE, GROU RAILWAY STATION (PICK AND DROP) PROCEED AN PASS SHELL GARAGE, PASS SALT ROCK HOTEL, J TURN RIGHT INTO COMPENSATION BEACH BOULEV NGERS), RETURN USING COMPENSATION BEACH R E PROCEED TO A TRAFFIC CIRCLE AND TURN LEFT XXI RANK USING BALLITO DRIVE TURN LEFT TO JOII	JTVILLE START I ID TURN LEFT IN OIN DOLPHIN CF (ARD ROAD PRO OAD , TURN LEF INTO BALLITO E N N2 PROCEED T JOIN ALBERT LU	RN LEFT INTO BALCOMB STREET, TURN RIGHT INTO GLEDOWMILL PICKING UP AND DROPPING OFF AT ETETE PROCEED TO TO SALT ROCK ROAD CROSS N2 FREEWAY PROCEED PASS RESCENT ROAD, JOIN OCEAN DRIVE, JOIN DOLPHIN CRESCENT CEED AND TURN INTO TAXI STOP NEXT TO SPAR (DROP OFF AND T TO JOIN HAWKINS ROAD, LEFT INTO BALLITO DRIVE PASS USINESS PARK (DROP OFF AND DICK UP PASSNEGERS) RETURN TURN LEFT TO JOIN SALT ROCK ROAD, TURN RIGHT TO JOIN R102 JTHULI STREET, TURN RIGHT INTO BALCOMB STREET AND TURN
12.3	22027Q22068T10	0191820 - STANGER TO PIETERMARITZBURG.		
	STREET, TURN AND PROCEED LEFT TO BHAME	RIGHT INTO MAHTMA GHANDI STREET WHICH BECC WITH R74 PROCEED AND TURN LEFT INTO R33 PRO	DMES ALBERT LU DCEED PASSING ROAD BECOMIN	ET, TURN RIGHT INTO BALCOMB STREET, TURN LEFT INTO CATO JTHULI STREET, JOIN R74, PASS MAPHUMULO, PASS KRANSKOP SEVEN OAK, PASS NEW HANOVER PROCEED WITH R33 AND TURN G CHURCH STREET TURN LEFT TO PIETERMARITZBURG TAXI SAME ROUTE).
12.4	22027Q2206W10	0191815 - STANGER TO DARNALL		
	GLEDOWMILL R	OAD, TURN LEFT INTO R102 TURN LEFT INTO D159	CROSS RAILWAY	EET, TURN LEFT INTO BALCOMB STREET, TURN RIGHT INTO V BRIDGE (PICK AND DROP PASSENGERS) PROCEED AND TURN VASSENGERS AT THE CORNER OF NALLAH AND SAMARDEE ROAD
12.5	22027Q2209QU1	0191818 - STANGER TO MANDENI.		
	ROAD, TURN LE PROCEED AND	FT TO JOIN R102 PROCEED PASSING NEWGEUDELA	AND, DARNAL, ZI AT THE SET OF	RN LEFT INTO BALCOMB STREET, TURN RIGHT INTO GLEDOWMILL NKWAZI, FORT PEARSON TUGELA, TURN LEFT TO JOIN D258 ROBOTS, PROCEED AND TURN LEFT INTO MANDENI TAXI RANK, NG THE SAME ROUTE.
12.6	22027Q220HJ00	197122 - STANGER TO BALLITO BAY.		
	FROM STANGER TAXI RANK AT THE CORNER OF CATO AND BALCOMB STREET, TURN LEFT INTO BALCOMB STREET, TURN RIGHT INTO GLEDOWMIL ROAD, TURN RIGHT INTO R102 PASS NTSHAWINI, MELLVILLE, GROUTVILLE START PICKING UP AND DROPPING OFF AT ETETE PROCEED TO SHAKASKRAAL RAILWAY STATION (PICK AND DROP) PROCEED AND TURN LEFT INTO SALT ROCK ROAD CROSS N2 FREEWAY PROCEED PASS SIZANI SCHOOL, PASS SHELL GRAGE, PASS SALT ROCK HOTEL, JOIN DOLPHIN CRESCENT ROAD, JOIN OCEAN DRIVE, JOIN DOLPHIN CRESCENT PROCEED AND TURN RIGHT INTO COMPENSATION BEACH BOULEVARD ROAD PROCEED AND TURN INTO TAXI STOP NEXT TO SPAR (DROP OFF AND PICK UP PASSENGERS), RETURN USING COMPENSATION BEACH ROAD, TURN LEFT TO JOIN HAWKINS ROAD, LEFT INTO BALLITO DRIVE PASS CALTEX GARAGE PROCEED TO A TRAFFIC CIRCLE AND TURN LEFT INTO BALLITO BUSINESS PARK (DROP OFF AND PICK UP PASSENGERS) RETURN TO STANGER TAXI RANK USING BALLITO DRIVE TURN LEFT TO JOIN NAL ROCK ROAD, TURN RIGHT TO JOIN RIGHT TO JOIN RIO PASS UMHLALI POLICE STATION, PASS STATION DE VERT TO JOIN ALBERT LUTHULI STREET, TURN RIGHT INTO BALCOMB STREET AND TURN LEFT INTO STANGER TAXI RANK (DROP OFF AND FICK UP PASSENGERS).			
12.7	KZNNRCBC601NS112332 - STANGER TO NTSHAWINI FROM STANGER TAXI RANK TURN RIGHT TO BALCOMB STREET TURN LEFT INTO CHIEF ALBERT STREET PROCEED STANGER PASSING POLICE STATION JOIN R102 TURN RIGHT AT GLEDOW CROSSING AND TURN RIGHT INTO NTSHAWINI AREA THEN LEFT AT MAGANGA COTTAGE TO DROP AND PICK PASSENGERS AND RETURN TO STANGER TAXI RANK ON THE SAME.			
12.8	KZNNRCBC601NS112363 - STANGER TO THEMBENI ONE FROM STANGER TAXI RANK TURN LEFT TO BALCOMB STREET TURN RIGHT TO R102, TURN LEFT BEFORE PASSING GROUTVILLE HIGH SCHOOL THEN INTO D226 AT THEMBENI ONE (MJOSTY STOP) TO DROP OFF AND PICK UP PASSENGERS AND RETURN TO STANGER TAXI RANK ON THE SAME ROUTE.			
12.9	KZNNRCBC601NS112394 - STANGER TO GLEDOW MILL FROM STANGER TAXI RANK TURN LEFT TO BALCOMB STREET TURN RIGHT INTO GLEDOW MILL ROAD CROSS R102 THEN PROCEED ALONG GLEDO MILL ROAD PASSING GLEDOW SUGAR MILL DROP OFF PASSENGERS TO GLEDOW MINI MARKET AND DROP OFF AND PICK UP PASSENGERS PROCEED TO GLEDOW MILL MINI MARKET AND DROP OFF AND PICK UP PASSENGERS AND RETURN TO STANGER TAXI RANK IN THE SAME ROUTE.			
12.10	FROM STANGER			OW MILL ROAD TURN LEFT INTO R102 TURN RIGHT INTO R74 RETURN TO STANGER TAXI RANK ON THE SAMEROUTE.
12.11	KZNNRCBC601NS112456 - STANGER TO NEWGEELERLAND FROM STANGER TAXI RANK LEFT BALCOMB STREET, TURN RIGHT TO GLEDOW MILL ROAD TURN RIGHT TO R102 TURN RIGHT INTO NEW GEELERLAND AND DROP OFF AND PICK UP PASSENGERS AND RETURN TO STANGER TYAXI RANK ON THE SAME ROUTE.			

		transport Department: Transport	GAZETTE LGKZNG35-2023-NOV
	SHIRLING SAME	Province of KwaZulu-Natal	REGION: ALL
2.12	FROM STANGER MAHATMA GANE	I ROAD TURN RIGHT INTO CATO STREET ALO	TURN LEFT INTO GLEDOW MILL RAOD TURN RIGHT INTO KING SHAKA, TURN LEFT INTO NG SHAKAVILLE, DROP OFF PASSENGER AND PICK UP TURN LEFT TO BAUHINIA RIGHT MDIMA RIGHT TO MAFAVUKE, RIGHT TO NOBAMBA RIGHT TO MFECANE AND DROP AXI RANK ON THE SAME ROUTE.
2.13	FROM STANGER		FT INTO GLEDMILL ROAD, TURN RIGHT INTO KING SHAKA PROCEED INTO DOESBURG ASSENGERS AND RETURN TO STANGER TAXI RANK ON THE SAME ROUTE.
2.14	FROM STANGER DOESBURGH RC	S112549 - STANGER TO DORINGKOP TAXI RANK RIGHT INTO BALCOMB STREET LE DAD, TURN LEFT TO P10 PASS SHAKAMBULA P/ N TO STANGER TAXI RANK ON THE SAME ROU	FT INTO GLEDOMILL ROAD, TURN RIGHT INTO KING SHAKA ROAD PROCEED ALONG ASS EMPUMELELO CLINIC LEFT INTO DORINGKOP DROP AND PICK UP PASSENGERS TE.
2.15	FROM STANGER GROUTVILLE CL	INIC PASS ALDENVILLE PRIMARY SCHOOL PAS	ROAD, TURN RIGHT INTO R102 PROCEED ALONG R102,, TURN LEFT AND PASS SS THE CHARLOTEDALE RAILWAY STATION, TURN LEFT TO CHARLOTEDALE INFORMAL I TO STANGER TAXI RANK ON THE SAME ROUTE.
2.16	FROM STANGER RIGHT TO R102	PASSING CRANBROOK ROAD PROCEED ALON	TO CHIEF ALBERT STREET PROCEED PASSING STANGER POLICE STATION, TURN G CRANBOOK ROAD AND PASS ZILUNGISELE PRIOMARY SCHOOL AND MGIGIMBE ICK AND DROP PASSENGERS AND RETURN TO STANGER TAXI RANK ON THE SAME
2.17	FROM STANGER NOKUKHANYA L		T AND LEFT TO ALBERT LUTHULI STREET JOIN R102 PROCEED AND TURN RIGHT TO N LEFT AT THE T JUNCTION PASS THE GRAVE YARD AT MELANDA TO DROP OF AND ON THE SAME ROUTE.
2.18	FROM STANGER STRAIGHT UNTIL FREEWAY, TURN	YOU JOIN N2 SOUTH FREEWAY PROCEED AN	IGHT TO GLEDOW MILL ROAD, LEFT TO R102 TURN RIGHT TO JOIN R74 PROCEED ID TURN TO THE FIRST LEFT TURN OFF, TURN RIGHT TO D226 AND CROSS OVER N2 &B TO ETHEMBENI TWO DROP OFF AND PICK UP PASSENGERS AND RETURN TO
2.19	FROM STANGER STATION TURN	RIGHT TO JOIN R102 TURN LEFT TINLEY MANO	IN LEFT INTO CHIEF ALBERT LUTHULI STREET PROCEED PASSING STANGER POLICE R ROAD PASS UNDERNEATH THE BRIDGE PROCEED STRAIGHT TO TINLEY MANOR URN TO STANGER TAXI RANK ON THE SAME ROUTE.
2.20	FROM STANGER	T TO R34 TURN RIGHT TO UNNAMED ROAD AF	TURN RIGHT TO GLEDOW MILL TURN LEFT TO R102 NORTH, PROCEED STRAIGHT TER MAXWELL TURN RIGHT TO COMMERCIAL ROAD AND TURN RIGHT INTO D RETURN TO STANGER TAXI RANK ON THE SAME ROUTE.
2.21	FROM STANGER JOIN N2 NORTH	FREEWAY PASS MTHUNZINI TOLL PLAZA, PRO	RN RIGHT INTO GLEDOW MILL ROAD LEFT INTO R102 RIGHT INTO R74 PROCEED TO CEED UNTIL TURN RIGHT TO JOIN TO JOIN R618 TURN LEFT TO INYATHI ROAD AND CK UP RETURN TO STANGER TAXI RANK ON THE SAME ROUTE.
2.22	FROM STANGER INTO R74 PASS TURN LEFT TO C	STANGER KEARSENEY, DROP OFF PASSENGE	BE ET TURN LEFT TO GLEDOW MILL TURN RIGHT INTO KING SHAKA STREET TURN LEFT RS PASS KWANYONGO SPAZA SHOP AT MADUNDUBE AND DROP OF PASSENGERS D EMKHAMBINI STOP AT MADUNDUBE, DROP OFF AND PICK UP AT RETURN TO
2.23	FROM STANGER		LEFT TO GLEDOW MILL ROAD, TURN RIGHT TO KING SHAKA ROAD PROCEED ALONG P OFF PASSENGERS AND RETURN TO STANGER TAXI RANK ON THE SAME ROUTE.
2.24	FROM STANGER STATION, TURN		LEFT TO CHIEF ALBERT LUTHULI STREET PROCEED PASSING STANGER POLICE RIGHT ON COMPENSATION ROAD PROCEED TO DRIEFONTEIN TAXI RANK DROP AND ON THE SAME ROUTE.
2.25	FROM STANGER ALONG R102 TU	RN LEFT SALT ROCK ROAD AND CROSSOVER I RS PASSING CBD TO BP GARAGE TO SHEFIELI	TURN RIGHT TO GLEDOW MILL ROAD PROCEED AND TURN RIGHT TO JOIN R102 N2 FREEWAY INTO SHEFIELD BEACH ROAD PROCEED SHEFIELD BEACH ROAD DROP D BEACH DROP OFF AND PICK UP PASSENGERS AND RETURN TO STANGER TAXI RANK
2.26	FROM STANGER R74, PROCEED		ET TURN LEFT INTO GLEDOW MILL ROUTE, RIGHT INTO KING SHAKA STREET LEFT INTO SREYTOWN TAXI RANK DROP OFF AND PICK UP PASSENGERS RETURN TO STANGER
2.27	KZNNRCBC601N FROM STANGER	S113076 - STANGER TO TETE TAXI RANK TURN INTO BALCOMB STREET TU	IRN LEFT INTO CHIEF ALBERT LUTHULI PROCEED PASSING STANGER POLICE STATION OP OFF AND PICK UP PASSENGER AND RETURN TO STANGER TAXI RANK ON THE
2.28	KZNNRCBC601N FROM STANGER R102 TURN RIGH		RN LEFT INTO CHIEF ALBERT STREET PASSING STANGER POLICE STATION TURN INTO TURN LEFT PROCEED TO SHOMBELA TOWNSHIP DROP OFF AND PICK UP PASSENGER
2.29	KZNNRCBC601N FROM STANGER R102 TURN RIGH	S113169 - STANGER TO NKOBONGO TAXI RANK TURN INTO BALCOMB STREET TUI	RN LEFT INTO CHIEF ALBERT STREET PASSING STANGER POLICE STATION TURN INTO ONGO TOWNSHIP DROP OFF AND PICK UP PASSENGER AND RETURN TO STQANGER
2.30	KZNNRCBC601N FROM STANGER	S113200 - STANGER TO SHAKASKRAAL (NKOB TAXI RANK TURN INTO BALCOMB STREET TU	ONGO) RN LEFT INTO CHIEF ALBERT STREET PASSING STANGER POLICE STATION TURN INTO AD PROCEED TO NKOBONGO TOWNSHIP DROP OFF AND PICK UP PASSENGER AND



transport Department: Transport Province of KwaZulu-Natal



LGKZNG35-2023-NOV

12.31	KZNNRCBC601NS113231 - STANGER TO GROUTVILLE FROM STANGER TAXI RANK TURN INTO BALCOMB STREET TURN LEFT INTO CHIEF ALBERT STREET PASSING STANGER POLICE STATIONTURN RIGHT TO JOIN R102 PASSING NONHLEVU HIGH SCHOOL AT GROUTVILLE DROP OFF AND PICK UP PASSENGER AND TURN RIGHT TO D393 AT GROUTVILLE DROP OFF AND PICK UP PASSENGERS AND RETURN TO STANGER TAXI RANK ON THE SAME ROUTE.
12.32	KZNNRCBC601NS113417 - STANGER TO NYATHIKAZI FROM STANGER TAXI RANK TURN INTO BALCOMB STREET TURN RIGHT GELDOW MILL ROAD, TURN LEFT INTO R102, TURN LEFT TO DARNALL ROAD, TURN LEFT AND PROCEED NYATHIKAZI PROCEED TO NYATHIKAZI DROP OFF AND PICK UP PASSENGER AND RETURN TO STANGER TAXI RANK ON THE SAME ROUTE
12.33	KZNNRCBC601NS113479 - STANGER TO HLOMENDLINI. FROM STANGER TAXI RANK TURN LEFT INTO BALCOMB STREET TURN RIGHT INTO GLEDOW MILL ROAD, TURN LEFT INTO R102 PROCEED, TURN LEFT BDWOOD ROAD PASS BP GARAGE PROCEED HLOMENDLINI TOWNSHIP DROP OF AND PICK UP PASSENGERS AND RETURN TO STANGER TAXI RANK ON THE SAME ROUTE.

		transport Department: Transport Province of KwaZulu-Natal		GAZETTE LGKZNG35-2023-NOV REGION: ALL
1)	Application Nun	nber: APP0166214	2)	Gazette Number: LGKZNG35-2023-NOV
3)	Applicant: BI GU ID NO. 77032452 Association: ST		4)	Applicant Address: PO BOX 4555 KWA-DUKUZA 4450
5)	Existing Licence ID NO. NOT APP	B Holder: NOT APPLICABLE LICABLE	6)	Existing Licence Holder Address: NOT APPLICABLE
7)	Type of applicat	ion: NEW OPERATING LICENCE	8)	Operating Licence Number: NOTAVAILABLE
9)	Vehicle Type: M	INIBUS	10)	1 X 15 (SEATED) + 0 (STANDING)
11)	Region: ILEMBE			
12.1	FROM STANGER GLEDOWMILL R PASS MTUNZINI PROCEED AND MANGUZI THEN	OAD, TURN LEFT INTO R102 PASSING MANDINI, GINGINI PASS EMPANGENI USING R102 JOIN N2 TO MTUBATUB/ TURN RIGHT INTO P55/2 PROCEED TO OPHONDWENI AN TURN RIGHT INTO MANGUZI TAXI RANK (DROP OFF AND	DLOVU AND A PASS HLU ND DROP OI	REET, TURN LEFT INTO BALCOMB STREET, TURN RIGHT INTO TURN LEFT INTO R66, TURN RIGHT INTO R102 TO MTHUNZINI, IHLUWE, PASS MKHUZE, TURN RIGHT INTO P522/1 PASS JOZINI FF PASSENGERS PROCEED AND JOIN R22, PROCEED UNTIL ASSENGERS AND BACK TO STANGER TAXI RANK)
12.2	FROM STANGEF ROAD, TURN RIC SHAKASKRAAL I SIZANI SCHOOL PROCEED AND PICK UP PASSEI CALTEX GARAG TO STANGER TA PASS UMHLALI	3HT INTO R102 PASS NTSHAWINI, MELLVILLE, GROUTVIL RAILWAY STATION (PICK AND DROP) PROCEED AND TU PASS SHELL GARAGE, PASS SALT ROCK HOTEL, JOIN FURN RIGHT INTO COMPENSATION BEACH BOULEVARD VGERS), RETURN USING COMPENSATION BEACH ROAD E PROCEED TO A TRAFFIC CIRCLE AND TURN LEFT INTO XI RANK USING BALLITO DRIVE TURN LEFT TO JOIN N2	LE START IRN LEFT IN DOLPHIN CI ROAD PRO , TURN LEF D BALLITO E PROCEED I ALBERT LU	RN LEFT INTO BALCOMB STREET, TURN RIGHT INTO GLEDOWMILL PICKING UP AND DROPPING OFF AT ETETE PROCEED TO ITO SALT ROCK ROAD CROSS N2 FREEWAY PROCEED PASS ESCENT ROAD, JOIN OCEAN DRIVE, JOIN DOLPHIN CRESCENT CEED AND TURN INTO TAXI STOP NEXT TO SPAR (DROP OFF AND T TO JOIN HAWKINS ROAD, LEFT INTO BALLITO DRIVE PASS USINESS PARK (DROP OFF AND DICK UP PASSENGERS) RETURN TURN LEFT TO JOIN SALT ROCK ROAD, TURN RIGHT TO JOIN R102 JTHULI STREET, TURN RIGHT INTO BALCOMB STREET AND TURN
12.3	22027Q22068T10	191820 - STANGER TO PIETERMARITZBURG.		
	STREET, TURN F AND PROCEED LEFT TO BHAMB	RIGHT INTO MAHTMA GHANDI STREET WHICH BECOMES NITH R74 PROCEED AND TURN LEFT INTO R33 PROCEEI	ALBERT LU D PASSING D BECOMIN	ET, TURN RIGHT INTO BALCOMB STREET, TURN LEFT INTO CATO JTHULI STREET, JOIN R74, PASS MAPHUMULO, PASS KRANSKOP SEVEN OAK, PASS NEW HANOVER PROCEED WITH R33 AND TURN IG CHURCH STREET TURN LEFT TO PIETERMARITZBURG TAXI SAME ROUTE).
12.4	22027Q2206W10	0191815 - STANGER TO DARNALL		
	GLEDOWMILL R	DAD, TURN LEFT INTO R102 TURN LEFT INTO D159 CROS	SS RAILWA	REET, TURN LEFT INTO BALCOMB STREET, TURN RIGHT INTO Y BRIDGE (PICK AND DROP PASSENGERS) PROCEED AND TURN PASSENGERS AT THE CORNER OF NALLAH AND SAMARDEE ROAD
12.5	22027Q2209QU1	0191818 - STANGER TO MANDENI.		
	ROAD, TURN LE PROCEED AND	FT TO JOIN R102 PROCEED PASSING NEWGEUDELAND,	DARNAL, Z HE SET OF	RN LEFT INTO BALCOMB STREET, TURN RIGHT INTO GLEDOWMILL NKWAZI, FORT PEARSON TUGELA, TURN LEFT TO JOIN D258 ROBOTS, PROCEED AND TURN LEFT INTO MANDENI TAXI RANK, NG THE SAME ROUTE.
12.6	22027Q220HJ00	197122 - STANGER TO BALLITO BAY.		
	ROAD, TURN RIC SHAKASKRAAL I SIZANI SCHOOL PROCEED AND PICK UP PASSEI CALTEX GARAG TO STANGER TA PASS UMHLALI F LEFT INTO STAN	SHT INTO R102 PASS NTSHAWINI, MELLVILLE, GROUTVIL RAILWAY STATION (PICK AND DROP) PROCEED AND TU PASS SHELL GARAGE, PASS SALT ROCK HOTEL, JOIN TURN RIGHT INTO COMPENSATION BEACH BOULEVARD VGERS), RETURN USING COMPENSATION BEACH ROAD E PROCEED TO A TRAFFIC CIRCLE AND TURN LEFT INTO XI RANK USING BALLITO DRIVE TURN LEFT TO JOIN N2 POLICE STATION, PASS STANGER POLICE STATION JOIN GER TAXI RANK (DROP OFF AND PICK UP PASSENGER:	LE START I IRN LEFT IN DOLPHIN CI ROAD PRO , TURN LEF D BALLITO E PROCEED	RN LEFT INTO BALCOMB STREET, TURN RIGHT INTO GLEDOWMILL PICKING UP AND DROPPING OFF AT ETTET PROCEED TO ITO SALT ROCK ROAD CROSS N2 FREEWAY PROCEED PASS RESCENT ROAD, JOIN OCEAN DRIVE, JOIN DOLPHIN CRESCENT CEED AND TURN INTO TAXI STOP NEXT TO SPAR (DROP OFF AND T TO JOIN HAWKINS ROAD, LEFT INTO BALLITO DRIVE PASS BUSINESS PARK (DROP OFF AND PICK UP PASSENGERS) RETURN FURN LEFT TO JOIN SALT ROCK ROAD, TURN RIGHT TO JOIN R102 JTHULI STREET, TURN RIGHT INTO BALCOMB STREET AND TURN
12.7	FROM STANGER STATION JOIN R	S112332 - STANGER TO NTSHAWINI I TAXI RANK TURN RIGHT TO BALCOMB STREET TURN LI 102 TURN RIGHT AT GLEDOW CROSSING AND TURN RIG RS AND RETURN TO STANGER TAXI RANK ON THE SAM	GHT INTO N	HIEF ALBERT STREET PROCEED STANGER PASSING POLICE ISHAWINI AREA THEN LEFT AT MAGANGA COTTAGE TO DROP AND
12.8	FROM STANGER			2, TURN LEFT BEFORE PASSING GROUTVILLE HIGH SCHOOL THEN GERS AND RETURN TO STANGER TAXI RANK ON THE SAME
12.9	FROM STANGER MILL ROAD PAS	SING GLEDOW SUGAR MILL DROP OFF PASSENGERS TO	GLEDOW	LEDOW MILL ROAD CROSS R102 THEN PROCEED ALONG GLEDOW MINI MARKET AND DROP OFF AND PICK UP PASSENGERS ERS AND RETURN TO STANGER TAXI RANK IN THE SAME ROUTE.
12.10	FROM STANGER			OW MILL ROAD TURN LEFT INTO R102 TURN RIGHT INTO R74 RETURN TO STANGER TAXI RANK ON THE SAMEROUTE.
12.11	FROM STANGER	S112456 - STANGER TO NEWGEELERLAND TAXI RANK LEFT BALCOMB STREET, TURN RIGHT TO G ND DROP OFF AND PICK UP PASSENGERS AND RETURN	LEDOW MIL TO STANG	L ROAD TURN RIGHT TO R102 TURN RIGHT INTO NEW ER TYAXI RANK ON THE SAME ROUTE.

2		transport Department:	GAZETTE LGKZNG35-2023-NOV
		Transport	REGION: ALL
	SUM SUM	Province of KwaZulu-Natal	NEGION. ALL
12.12	FROM STANGER MAHATMA GANI INTO SHAKAVILI	DI ROAD TURN RIGHT INTO CATO STREET A	EET TURN LEFT INTO GLEDOW MILL RAOD TURN RIGHT INTO KING SHAKA, TURN LEFT INT LONG SHAKAVILLE, DROP OFF PASSENGER AND PICK UP TURN LEFT TO BAUHINIA RIGHT TO MDIMA RIGHT TO MAFAVUKE, RIGHT TO NOBAMBA RIGHT TO MFECANE AND DROP R TAXI RANK ON THE SAME ROUTE.
12.13	FROM STANGER		I LEFT INTO GLEDMILL ROAD, TURN RIGHT INTO KING SHAKA PROCEED INTO DOESBURG P PASSENGERS AND RETURN TO STANGER TAXI RANK ON THE SAME ROUTE.
12.14	FROM STANGER DOESBURGH RO		LEFT INTO GLEDOMILL ROAD, TURN RIGHT INTO KING SHAKA ROAD PROCEED ALONG A PASS EMPUMELELO CLINIC LEFT INTO DORINGKOP DROP AND PICK UP PASSENGERS OUTE.
12.15	FROM STANGER GROUTVILLE CL	INIC PASS ALDENVILLE PRIMARY SCHOOL	ILL ROAD, TURN RIGHT INTO R102 PROCEED ALONG R102., TURN LEFT AND PASS PASS THE CHARLOTEDALE RAILWAY STATION, TURN LEFT TO CHARLOTEDALE INFORMA JRN TO STANGER TAXI RANK ON THE SAME ROUTE.
12.16	FROM STANGER RIGHT TO R102	PASSING CRANBROOK ROAD PROCEED AL	EFT TO CHIEF ALBERT STREET PROCEED PASSING STANGER POLICE STATION, TURN ONG CRANBOOK ROAD AND PASS ZILUNGISELE PRIOMARY SCHOOL AND MGIGIMBE IK PICK AND DROP PASSENGERS AND RETURN TO STANGER TAXI RANK ON THE SAME
12.17	FROM STANGER NOKUKHANYA L		REET AND LEFT TO ALBERT LUTHULI STREET JOIN R102 PROCEED AND TURN RIGHT TO URN LEFT AT THE T JUNCTION PASS THE GRAVE YARD AT MELANDA TO DROP OF AND INK ON THE SAME ROUTE.
12.18	FROM STANGER STRAIGHT UNTI FREEWAY, TUR	L YOU JOIN N2 SOUTH FREEWAY PROCEED	N, RIGHT TO GLEDOW MILL ROAD, LEFT TO R102 TURN RIGHT TO JOIN R74 PROCEED) AND TURN TO THE FIRST LEFT TURN OFF, TURN RIGHT TO D226 AND CROSS OVER N2 G B&B TO ETHEMBENI TWO DROP OFF AND PICK UP PASSENGERS AND RETURN TO
12.19	FROM STANGER STATION TURN	RIGHT TO JOIN R102 TURN LEFT TINLEY MA	TURN LEFT INTO CHIEF ALBERT LUTHULI STREET PROCEED PASSING STANGER POLICE INOR ROAD PASS UNDERNEATH THE BRIDGE PROCEED STRAIGHT TO TINLEY MANOR RETURN TO STANGER TAXI RANK ON THE SAME ROUTE.
12.20	FROM STANGER	T TO R34 TURN RIGHT TO UNNAMED ROAD	EET TURN RIGHT TO GLEDOW MILL TURN LEFT TO R102 NORTH, PROCEED STRAIGHT) AFTER MAXWELL TURN RIGHT TO COMMERCIAL ROAD AND TURN RIGHT INTO) AND RETURN TO STANGER TAXI RANK ON THE SAME ROUTE.
12.21	FROM STANGER JOIN N2 NORTH	FREEWAY PASS MTHUNZINI TOLL PLAZA, F	TURN RIGHT INTO GLEDOW MILL ROAD LEFT INTO R102 RIGHT INTO R74 PROCEED TO ROCEED UNTIL TURN RIGHT TO JOIN TO JOIN R618 TURN LEFT TO INYATHI ROAD AND PICK UP RETURN TO STANGER TAXI RANK ON THE SAME ROUTE.
12.22	FROM STANGER INTO R74 PASS TURN LEFT TO 0	STANGER KEARSENEY, DROP OFF PASSEN	IDUBE REET TURN LEFT TO GLEDOW MILL TURN RIGHT INTO KING SHAKA STREET TURN LEFT IGERS PASS KWANYONGO SPAZA SHOP AT MADUNDUBE AND DROP OF PASSENGERS TO EMKHAMBINI STOP AT MADUNDUBE, DROP OFF AND PICK UP AT RETURN TO
12.23	FROM STANGER		IRN LEFT TO GLEDOW MILL ROAD, TURN RIGHT TO KING SHAKA ROAD PROCEED ALONG ROP OFF PASSENGERS AND RETURN TO STANGER TAXI RANK ON THE SAME ROUTE.
12.24	FROM STANGER STATION, TURN	IS112921 - STANGER TO DRIEFONTEIN TAXI RANK, RIGHT BALCOMBE STREET, TU RIGHT TO R102 PROCEED ALONG R102, TU NGERS AND RETURN TO STANGER TAXI RA	JRN LEFT TO CHIEF ALBERT LUTHULI STREET PROCEED PASSING STANGER POLICE IRN RIGHT ON COMPENSATION ROAD PROCEED TO DRIEFONTEIN TAXI RANK DROP AND INK ON THE SAME ROUTE.
12.25	FROM STANGER ALONG R102 TU	RN LEFT SALT ROCK ROAD AND CROSSOV RS PASSING CBD TO BP GARAGE TO SHEF	EET TURN RIGHT TO GLEDOW MILL ROAD PROCEED AND TURN RIGHT TO JOIN R102 ER N2 FREEWAY INTO SHEFIELD BEACH ROAD PROCEED SHEFIELD BEACH ROAD DROP IELD BEACH DROP OFF AND PICK UP PASSENGERS AND RETURN TO STANGER TAXI RAN
12.26	FROM STANGER R74, PROCEED		REET TURN LEFT INTO GLEDOW MILL ROUTE, RIGHT INTO KING SHAKA STREET LEFT INT TO GREYTOWN TAXI RANK DROP OFF AND PICK UP PASSENGERS RETURN TO STANGER
12.27	FROM STANGER		TURN LEFT INTO CHIEF ALBERT LUTHULI PROCEED PASSING STANGER POLICE STATION DROP OFF AND PICK UP PASSENGER AND RETURN TO STANGER TAXI RANK ON THE
12.28	FROM STANGER R102 TURN RIGI		TURN LEFT INTO CHIEF ALBERT STREET PASSING STANGER POLICE STATION TURN INT DOL TURN LEFT PROCEED TO SHOMBELA TOWNSHIP DROP OFF AND PICK UP PASSENGE TE.
12.29	FROM STANGER R102 TURN RIGI	IS113169 - STANGER TO NKOBONGO R TAXI RANK TURN INTO BALCOMB STREET HT INTO CEMETERY ROAD PROCEED TO NK HE SAME ROUTE.	TURN LEFT INTO CHIEF ALBERT STREET PASSING STANGER POLICE STATION TURN INT COBONGO TOWNSHIP DROP OFF AND PICK UP PASSENGER AND RETURN TO STQANGER
12.30	FROM STANGER R102 INTO SHAP		OBONGO) TURN LEFT INTO CHIEF ALBERT STREET PASSING STANGER POLICE STATION TURN INT ROAD PROCEED TO NKOBONGO TOWNSHIP DROP OFF AND PICK UP PASSENGER AND





 KZNNRCBC601NS113231 - STANGER TO GROUTVILLE FROM STANGER TAXI RANK TURN INTO BALCOMB STREET TURN LEFT INTO CHIEF ALBERT STREET PASSING STANGER POLICE STATIONTURN RIGHT TO JOIN R102 PASSING NONHLEVU HIGH SCHOOL AT GROUTVILLE DROP OFF AND PICK UP PASSENGER AND TURN RIGHT TO D393 AT GROUTVILLE DROP OFF AND PICK UP PASSENGERS AND RETURN TO STANGER TAXI RANK ON THE SAME ROUTE.
 KZNNRCBC601NS113417 - STANGER TO NYATHIKAZI FROM STANGER TAXI RANK TURN INTO BALCOMB STREET TURN RIGHT GELDOW MILL ROAD, TURN LEFT INTO R102, TURN LEFT TO DARNALL ROAD, TURN LEFT AND PROCEED NYATHIKAZI PROCEED TO NYATHIKAZI DROP OFF AND PICK UP PASSENGER AND RETURN TO STANGER TAXI RANK ON THE SAME ROUTE
KZNNRCBC601NS113479 - STANGER TO HLOMENDLINI. FROM STANGER TAXI RANK TURN LEFT INTO BALCOMB STREET TURN RIGHT INTO GLEDOW MILL ROAD, TURN LEFT INTO R102 PROCEED, TURN LEFT BDWOOD ROAD PASS BP GARAGE PROCEED HLOMENDLINI TOWNSHIP DROP OF AND PICK UP PASSENGERS AND RETURN TO STANGER TAXI RANK ON THE SAME ROUTE.

		transport Department: Transport Province of KwaZulu-Natal		GAZETTE LGKZNG35-2023-NOV REGION: ALL	
	Arrelia etiare Nor			0	
1) 3)	Applicant: BI GI ID NO. 77032452		2) 4)	Gazette Number: LGKZNG35-2023-NOV Applicant Address: PO BOX 4555 KWA-DUKUZA 4450	
5)	Existing Licenc ID NO. NOT APP	e Holder: NOT APPLICABLE PLICABLE	6)	Existing Licence Holder Address: NOT APPLICABLE	
7)	Type of applicat	tion: NEW OPERATING LICENCE	8)	Operating Licence Number: NOTAVAILABLE	
9)	Vehicle Type: M	INIBUS	10)	1 X 15 (SEATED) + 0 (STANDING)	
11)	Region: ILEMBE	E			
12.1	FROM STANGER GLEDOWMILL R PASS MTUNZINI PROCEED AND	OAD, TURN LEFT INTO R102 PASSING MANDINI , , PASS EMPANGENI USING R102 JOIN N2 TO MTU TURN RIGHT INTO P55/2 PROCEED TO OPHONDV	GINGINDLOVU AND BATUBA PASS HLU VENI AND DROP O	REET, TURN LEFT INTO BALCOMB STREET, TURN RIGHT INTO I TURN LEFT INTO R66, TURN RIGHT INTO R102 TO MTHUNZINI, IHLUWE, PASS MKHUZE, TURN RIGHT INTO P522/1 PASS JOZINI FF PASSENGERS PROCEED AND JOIN R22, PROCEED UNTIL ASSENGERS AND BACK TO STANGER TAXI RANK)	
12.2	FROM STANGEF ROAD, TURN RI SHAKASKRAAL SIZANI SCHOOL PROCEED AND PICK UP PASSE CALTEX GRAAG TO STANGER T/ PASS UMHLALI	GHT INTO R102 PASS NTSHAWINI, MELLVILLE, GR RAILWAY STATION (PICK AND DROP) PROCEED , PASS SHELL GARAGE, PASS SALT ROCK HOTEL TURN RIGHT INTO COMPENSATION BEACH BOUL NGERS), RETURN USING COMPENSATION BEACH E PROCEED TO A TRAFFIC CIRCLE AND TURN LE XI RANK USING BALLITO DRIVE TURN LEFT TO JI	20UTVILLE START I AND TURN LEFT IN . JOIN DOLPHIN CI EVARD ROAD PRO I ROAD , TURN LEF FT INTO BALLITO E OIN N2 PROCEED ON JOIN ALBERT LI	RN LEFT INTO BALCOMB STREET, TURN RIGHT INTO GLEDOWMILL PICKING UP AND DROPPING OFF AT ETETE PROCEED TO ITO SALT ROCK ROAD CROSS N2 FREEWAY PROCEED PASS RESCENT ROAD, JOIN OCEAN DRIVE, JOIN DOLPHIN CRESCENT CEED AND TURN INTO TAXI STOP NEXT TO SPAR (DROP OFF AND T TO JOIN HAWKINS ROAD, LEFT INTO BALLITO DRIVE PASS SUSINESS PARK (DROP OFF AND PICK UP PASSENGERS) RETURN FURN LEFT TO JOIN SALT ROCK ROAD, TURN RIGHT TO JOIN R102 JTHULI STREET, TURN RIGHT INTO BALCOMB STREET AND TURN	
12.3		0191820 - STANGER TO PIETERMARITZBURG.	21102110).		
	FROM STANGER TAXI RANK RIGHT AT THE CORNER OF CATO AND BALCOMB STREET, TURN RIGHT INTO BALCOMB STREET, TURN LEFT INTO CATO STREET, TURN RIGHT INTO MAHTMA GHANDI STREET WHICH BECOMES ALBERT LUTHULI STREET, JOIN R74, PASS MAPHUMULO, PASS KRANSKOP AND PROCEED WITH R74 PROCEED AND TURN LEFT INTO R33 PROCEED PASSING SEVEN OAK, PASS NEW HANOVER PROCEED WITH R33 AND TURN LEFT TO BHAMBATHA ROAD WHICH BECOMES DR CHOTA MOTALA ROAD BECOMING CHURCH STREET TURN LEFT TO PIETERMARITZBURG TAXI RANK (DROP OFF AND PICK UP PASSENGERS TO STANGER TAXI RANK USING THE SAME ROUTE).				
12.4	22027Q2206W100191815 - STANGER TO DARNALL FROM STANGER TAXI RANK AT THE CORNER OF CATO STREET AND BALCOMB STREET, TURN LEFT INTO BALCOMB STREET, TURN RIGHT INTO GLEDOWMILL ROAD, TURN LEFT INTO R102 TURN LEFT INTO D159 CROSS RAILWAY BRIDGE (PICK AND DROP PASSENGERS) PROCEED AND TURN RIGHT, CROSS A BRIDGE TOWARDS HULLET SUGARMILL DROP OFF AND PICK UP PASSENGERS AT THE CORNER OF NALLAH AND SAMARDEE ROAD IN DARNALL.				
12.5	22027Q2209QU1 FROM STANGER ROAD, TURN LE PROCEED AND	FT TO JOIN R102 PROCEED PASSING NEWGEUDE	ELAND, DARNAL, Z T AT THE SET OF	RN LEFT INTO BALCOMB STREET, TURN RIGHT INTO GLEDOWMILL INKWAZI, FORT PEARSON TUGELA, TURN LEFT TO JOIN D258 ROBOTS, PROCEED AND TURN LEFT INTO MANDENI TAXI RANK, NG THE SAME ROUTE.	
12.6	22027Q220HJ00	197122 - STANGER TO BALLITO BAY.			
	FROM STANGER TAXI RANK AT THE CORNER OF CATO AND BALCOMB STREET, TURN LEFT INTO BALCOMB STREET, TURN RIGHT INTO GLEDOWMILL ROAD, TURN RIGHT INTO R102 PASS NTSHAWINI, MELLVILLE, GROUTVILLE START PICKING UP AND DROPPING OFF AT ETETE PROCEED TO SHAKASKRAAL RAILWAY STATION (PICK AND DROP) PROCEED AND TURN LEFT INTO SALT ROCK ROAD CROSS N2 FREEWAY PROCEED PASS SIZANI SCHOOL, PASS SHELL GARAGE, PASS SALT ROCK HOTEL, JOIN DOLPHIN CRESCENT ROAD, JOIN OCEAN DRIVE, JOIN DOLPHIN CRESCENT PROCEED AND TURN RIGHT INTO COMPENSATION BEACH BOULEVARD ROAD PROCEED AND TURN INTO TAXI STOP NEXT TO SPAR (DROP OFF AND PICK UP PASSENGERS), RETURN USING COMPENSATION BEACH BOULEVARD ROAD PROCEED AND TURN INTO TAXI STOP NEXT TO SPAR (DROP OFF AND PICK UP PASSENGERS), RETURN USING COMPENSATION BEACH ROAD, TURN LEFT TO JOIN HAWKINS ROAD, LEFT INTO BALLITO DRIVE PASS CALTEX GARAGE PROCEED TO A TRAFFIC CIRCLE AND TURN LEFT TO TO BALLITO BUSINESS PARK (DROP OFF AND PICK UP PASSENGERS) RETURN TO STANGER TAXI RANK USING BALLITO DRIVE TURN LEFT TO JOIN NA PROCEED TURN LEFT TO JOIN SALT ROCK ROAD, TURN RIGHT TO JOIN R102 PASS UMHLALI POLICE STATION, PASS STARGER POLICE STATION JOIN ALBERT LUTHULI STREET, TURN RIGHT INTO BALCOMB STREET AND TURN LEFT INTO STANGER TAXI RANK (DROP OFF AND PICK UP PASSENGERS)).				
12.7	FROM STANGER STATION JOIN F		JRN RIGHT INTO N	HIEF ALBERT STREET PROCEED STANGER PASSING POLICE TSHAWINI AREA THEN LEFT AT MAGANGA COTTAGE TO DROP AND	
12.8	FROM STANGER	IS112363 - STANGER TO THEMBENI ONE R TAXI RANK TURN LEFT TO BALCOMB STREET TI HEMBENI ONE (MJOSTY STOP) TO DROP OFF AND	URN RIGHT TO R10 D PICK UP PASSEN	2, TURN LEFT BEFORE PASSING GROUTVILLE HIGH SCHOOL THEN GERS AND RETURN TO STANGER TAXI RANK ON THE SAME	
12.9	FROM STANGER MILL ROAD PAS	SING GLEDOW SUGAR MILL DROP OFF PASSENG	SERS TO GLEDOW	LEDOW MILL ROAD CROSS R102 THEN PROCEED ALONG GLEDOW MINI MARKET AND DROP OFF AND PICK UP PASSENGERS ERS AND RETURN TO STANGER TAXI RANK IN THE SAME ROUTE.	
12.10	FROM STANGER			OOW MILL ROAD TURN LEFT INTO R102 TURN RIGHT INTO R74 RETURN TO STANGER TAXI RANK ON THE SAMEROUTE.	
12.11	FROM STANGER	IS112456 - STANGER TO NEWGEELERLAND R TAXI RANK LEFT BALCOMB STREET, TURN RIGH ND DROP OFF AND PICK UP PASSENGERS AND R		L ROAD TURN RIGHT TO R102 TURN RIGHT INTO NEW ER TYAXI RANK ON THE SAME ROUTE.	

2		transport Department: Transport	GAZETTE LGKZNG35-2023-NOV
	ASSAULTER SALAR	Province of KwaZulu-Natal	REGION: ALL
2.12	FROM STANGER MAHATMA GANE INTO SHAKAVILL	I ROAD TURN RIGHT INTO CATO STREET ALO	TURN LEFT INTO GLEDOW MILL RAOD TURN RIGHT INTO KING SHAKA, TURN LEFT INTO VG SHAKAVILLE, DROP OFF PASSENGER AND PICK UP TURN LEFT TO BAUHINIA RIGHT MDIMA RIGHT TO MAFAVUKE, RIGHT TO NOBAMBA RIGHT TO MFECANE AND DROP AXI RANK ON THE SAME ROUTE.
2.13	FROM STANGER		FT INTO GLEDMILL ROAD, TURN RIGHT INTO KING SHAKA PROCEED INTO DOESBURG ASSENGERS AND RETURN TO STANGER TAXI RANK ON THE SAME ROUTE.
2.14	FROM STANGER DOESBURGH RC	S112549 - STANGER TO DORINGKOP . TAXI. RANK RIGHT INTO BALCOMB STREET LE)AD, TURN LEFT TO P10 PASS SHAKAMBULA P, I TO STANGER TAXI. RANK ON THE SAME ROU"	FT INTO GLEDOMILL ROAD, TURN RIGHT INTO KING SHAKA ROAD PROCEED ALONG ASS EMPUMELELO CLINIC LEFT INTO DORINGKOP DROP AND PICK UP PASSENGERS TE.
2.15	FROM STANGER GROUTVILLE CL	INIC PASS ALDENVILLE PRIMARY SCHOOL PAS	ROAD, TURN RIGHT INTO R102 PROCEED ALONG R102,, TURN LEFT AND PASS IS THE CHARLOTEDALE RAILWAY STATION, TURN LEFT TO CHARLOTEDALE INFORMAL I TO STANGER TAXI RANK ON THE SAME ROUTE.
2.16	KZNNRCBC601N FROM STANGER RIGHT TO R102 I	S112611 - STANGER TO CRANBROOK TAXI RANK RIGHT TO BALCOMB STREET LEFT PASSING CRANBROOK ROAD PROCEED ALONG	TO CHIEF ALBERT STREET PROCEED PASSING STANGER POLICE STATION, TURN G CRANBOOK ROAD AND PASS ZILUNGISELE PRIOMARY SCHOOL AND MGIGIMBE ICK AND DROP PASSENGERS AND RETURN TO STANGER TAXI RANK ON THE SAME
2.17	FROM STANGER NOKUKHANYA L		T AND LEFT TO ALBERT LUTHULI STREET JOIN R102 PROCEED AND TURN RIGHT TO N LEFT AT THE T JUNCTION PASS THE GRAVE YARD AT MELANDA TO DROP OF AND ON THE SAME ROUTE.
2.18	FROM STANGER STRAIGHT UNTIL FREEWAY, TURN	YOU JOIN N2 SOUTH FREEWAY PROCEED AN	IGHT TO GLEDOW MILL ROAD, LEFT TO R102 TURN RIGHT TO JOIN R74 PROCEED ID TURN TO THE FIRST LEFT TURN OFF, TURN RIGHT TO D226 AND CROSS OVER N2 &B TO ETHEMBENI TWO DROP OFF AND PICK UP PASSENGERS AND RETURN TO
2.19	FROM STANGER STATION TURN F	RIGHT TO JOIN R102 TURN LEFT TINLEY MANO	IN LEFT INTO CHIEF ALBERT LUTHULI STREET PROCEED PASSING STANGER POLICE R ROAD PASS UNDERNEATH THE BRIDGE PROCEED STRAIGHT TO TINLEY MANOR JRN TO STANGER TAXI RANK ON THE SAME ROUTE.
2.20	FROM STANGER UNTIL TURN LEF	T TO R34 TURN RIGHT TO UNNAMED ROAD AF	TURN RIGHT TO GLEDOW MILL TURN LEFT TO R102 NORTH, PROCEED STRAIGHT TER MAXWELL TURN RIGHT TO COMMERCIAL ROAD AND TURN RIGHT INTO D RETURN TO STANGER TAXI RANK ON THE SAME ROUTE.
2.21	FROM STANGER JOIN N2 NORTH	FREEWAY PASS MTHUNZINI TOLL PLAZA, PRO	RN RIGHT INTO GLEDOW MILL ROAD LEFT INTO R102 RIGHT INTO R74 PROCEED TO CEED UNTIL TURN RIGHT TO JOIN TO JOIN R618 TURN LEFT TO INYATHI ROAD AND XK UP RETURN TO STANGER TAXI RANK ON THE SAME ROUTE.
2.22	FROM STANGER INTO R74 PASS S TURN LEFT TO G	STANGER KEARSENEY, DROP OFF PASSENGE	BE ET TURN LEFT TO GLEDOW MILL TURN RIGHT INTO KING SHAKA STREET TURN LEFT RS PASS KWANYONGO SPAZA SHOP AT MADUNDUBE AND DROP OF PASSENGERS EMKHAMBINI STOP AT MADUNDUBE, DROP OFF AND PICK UP AT RETURN TO
2.23	FROM STANGER	S112890 - STANGER TO SANSOSI TAXI RANK LEFT TO BALCOMB STREET TURN ND TURN LEFT TO SANSOSI PICK UP AND DROF	LEFT TO GLEDOW MILL ROAD, TURN RIGHT TO KING SHAKA ROAD PROCEED ALONG P OFF PASSENGERS AND RETURN TO STANGER TAXI RANK ON THE SAME ROUTE.
2.24	FROM STANGER STATION, TURN		LEFT TO CHIEF ALBERT LUTHULI STREET PROCEED PASSING STANGER POLICE RIGHT ON COMPENSATION ROAD PROCEED TO DRIEFONTEIN TAXI RANK DROP AND ON THE SAME ROUTE.
2.25	FROM STANGER ALONG R102 TU	RN LEFT SALT ROCK ROAD AND CROSSOVER RS PASSING CBD TO BP GARAGE TO SHEFIELI	TURN RIGHT TO GLEDOW MILL ROAD PROCEED AND TURN RIGHT TO JOIN R102 N2 FREEWAY INTO SHEFIELD BEACH ROAD PROCEED SHEFIELD BEACH ROAD DROP D BEACH DROP OFF AND PICK UP PASSENGERS AND RETURN TO STANGER TAXI RANK
2.26	FROM STANGER R74, PROCEED A		ET TURN LEFT INTO GLEDOW MILL ROUTE, RIGHT INTO KING SHAKA STREET LEFT INTO SREYTOWN TAXI RANK DROP OFF AND PICK UP PASSENGERS RETURN TO STANGER
2.27	KZNNRCBC601N FROM STANGER	S113076 - STANGER TO TETE TAXI RANK TURN INTO BALCOMB STREET TU	RN LEFT INTO CHIEF ALBERT LUTHULI PROCEED PASSING STANGER POLICE STATION OP OFF AND PICK UP PASSENGER AND RETURN TO STANGER TAXI RANK ON THE
2.28	KZNNRCBC601N FROM STANGER R102 TURN RIGH		RN LEFT INTO CHIEF ALBERT STREET PASSING STANGER POLICE STATION TURN INTO TURN LEFT PROCEED TO SHOMBELA TOWNSHIP DROP OFF AND PICK UP PASSENGER
2.29	KZNNRCBC601N FROM STANGER R102 TURN RIGH	S113169 - STANGER TO NKOBONGO TAXI RANK TURN INTO BALCOMB STREET TUI	RN LEFT INTO CHIEF ALBERT STREET PASSING STANGER POLICE STATION TURN INTO ONGO TOWNSHIP DROP OFF AND PICK UP PASSENGER AND RETURN TO STQANGER
2.30	KZNNRCBC601N FROM STANGER R102 INTO SHAK	S113200 - STANGER TO SHAKASKRAAL (NKOB TAXI RANK TURN INTO BALCOMB STREET TU	ONGO) RN LEFT INTO CHIEF ALBERT STREET PASSING STANGER POLICE STATION TURN INTO AD PROCEED TO NKOBONGO TOWNSHIP DROP OFF AND PICK UP PASSENGER AND



transport Department: Transport Province of KwaZulu-Natal

GAZETTE

LGKZNG35-2023-NOV

12.31	KZNNRCBC601NS113231 - STANGER TO GROUTVILLE FROM STANGER TAXI RANK TURN INTO BALCOMB STREET TURN LEFT INTO CHIEF ALBERT STREET PASSING STANGER POLICE STATIONTURN RIGHT TO JOIN R102 PASSING NONHLEVU HIGH SCHOOL AT GROUTVILLE DROP OFF AND PICK UP PASSENGER AND TURN RIGHT TO D393 AT GROUTVILLE DROP OFF AND PICK UP PASSENGERS AND RETURN TO STANGER TAXI RANK ON THE SAME ROUTE.
12.32	KZNNRCBC601NS113417 - STANGER TO NYATHIKAZI FROM STANGER TAXI RANK TURN INTO BALCOMB STREET TURN RIGHT GELDOW MILL ROAD, TURN LEFT INTO R102, TURN LEFT TO DARNALL ROAD, TURN LEFT AND PROCEED NYATHIKAZI PROCEED TO NYATHIKAZI DROP OFF AND PICK UP PASSENGER AND RETURN TO STANGER TAXI RANK ON THE SAME ROUTE
12.33	KZNNRCBC601NS113479 - STANGER TO HLOMENDLINI. FROM STANGER TAXI RANK TURN LEFT INTO BALCOMB STREET TURN RIGHT INTO GLEDOW MILL ROAD, TURN LEFT INTO R102 PROCEED, TURN LEFT BDWOOD ROAD PASS BP GARAGE PROCEED HLOMENDLINI TOWNSHIP DROP OF AND PICK UP PASSENGERS AND RETURN TO STANGER TAXI RANK ON THE SAME ROUTE.

	transport Department: Transport		GAZETTE LGKZNG35-2023-NOV		
4	Province of KwaZulu-Natal		REGION: ALL		
1)	Application Number: APP0166616	2)	Gazette Number: LGKZNG35-2023-NOV		
3)	Applicant: NM GUMEDE ID NO. 6209160585080 Association: MAPHUMULO TAXI OWNERS ASSOCAITION	4)	Applicant Address: PO BOX 201 KRANSKOP 3268		
5)	Existing Licence Holder: NOT APPLICABLE ID NO. NOT APPLICABLE	6)	Existing Licence Holder Address: NOT APPLICABLE		
7)	Type of application: NEW OPERATING LICENCE	8)	Operating Licence Number: NOTAVAILABLE		
9)	Vehicle Type: MINIBUS	10)	1 X 15 (SEATED) + 0 (STANDING)		
11)	Region: ILEMBE				
12.1	1 KZPRERC2804478 - MAPHUMULO TO STANGER FROM MAPHUMULO TAXI RANK ALONG D893 AND PROCEED WITH D893 TURN LEFT TO JOIN R74 TO GREYTOWN, TURN LEFT TO D379, PROCEED TO THULIMI PRIMARY TO LOAD AND OFFLOAD PASSENGERS, PROCEED TO NYONEBOVU AND TURN BACK USING D379 PICK AND DROP AT THULIMI STORE, PROCEED AND TURN RIGHT TO JOIN R74, TURN RIGHT TO SILVERSTREAM STORE TO PICK AND DROP PASSENGERS AND TURN BACK TO R74, PROCEED AND TURN RIGHT TO JOIN R74, TURN RIGHT TO SILVERSTREAM STORE TO PICK AND DROP PASSENGERS AND TURN BACK USING D1527, PROCEED AND TURN RIGHT TO JOIN R74, TURN RIGHT TO SILVERSTREAM STORE TO PICK AND DROP PASSENGERS AND TURN BACK USING D1527, PROCEED AND PICK AND DROP AT MENYEZWAYO SCHOOL, PROCEED TO PICK AND DROP AT IMPANGELE SCHOOL AND DACK WITH D1541 CROSS R74 AND JOIN D1527, PROCEED TO NHLOKOZI HIGH SCHOOL TO PICK AND DROP AND RETURN WITH D1540 AND TURN LEFT TO R74, PROCEED TO NHLOKOZI HIGH SCHOOL, PROCEED TO NHLOKOZI HIGH SCHOOL PICK AND DROP AND RETURN WITH D1540 AND TURN LEFT TO R74, PROCEED AND D1527 THEN TURN RIGHT AT KWA MXHOSA TO JOIN R74, PROCEED AND TURN LEFT TO R74, PROCEED AND TURN RIGHT TO D1528, PROCEED AND D1527 THEN TURN RIGHT SCHOOL PICK AND DROP AND RETURN WITH D1540 AND TURN LEFT TO R74, PROCEED AND TURN BACK AT OCHENI PRIMARY SCHOOL PICK AND DROP AND RETURN BACK USING D1528 AND TURN LEFT TO D1528, PROCEED AND TURN BACK AT OCHENI PRIMARY SCHOOL PICK AND DROP AND RETURN BACK USING D1528 AND TURN LEFT TO MAN SCHOOL AND RETURN BACK TO JOIN D1528 AND TURN RIGHT TO R74, PROCEED AND TURN LEFT TO JOIN D881 TO MPHISE RIVER, PROCEED AND TURN RIGHT AND TURN NEXT TO MPHISE SCHOOL/MPHISE CLINC TURN BACK AND DROP ALONG THE ROUTE, CROSS MPHISE RIVER, PROCEED AND TURN RIGHT AND TURN NEXT TO MPHISE SCHOOL/MPHISE CLINC TURN BACK AND TURN LEFT TO JOIN D881 PICK UP AND TURN RIGHT TO JOIN R74, PROCEED AND TURN RIGHT TO PICK UP A TO MHLOAD HOSPITAL PICK AND DROP AND PROCEED TURN RIGHT TO JOIN R74, PROCEED AND TURN RIGHT TO PICK UP AT UMPHUMULO HOSPITAL PICK AND DROP AND PROCEED AND TURN BACK, THEN TURN				
12.2	KZPRERC2804527 - MAPHUMULO TO STANGER MAPHUMULO TAXI RANK ALONG TURN LEFT TO D983, THEN TURN RIGHT TO P711, PROCEED AND TURN RIGHT TO D1527, PROCEED PICK AND DROP AT SIPHAMANDLA SCHOOL, PROCEED TO PICK AND DROP AT HLIMBITHWA SCHOOL AND TURN BACK USING D1527, PROCEED AND TURN LEFT TO JOIN P711, PROCEED AND TURN LEFT TO JOIN D893, TURN RIGHT TO PICK AND DROP AT MAPHUMULO TAXI RANK, TURN BACK AND TURN LEFT OR RIGHT WITH D893, PROCEED AND TURN RIGHT TO JOIN R74, PROCEED AND TURN TO JOIN KING SHAKA TURN LEFT TO GLEDOW MILL ROAD AND RIGHT TO BALCOMB STREET AND TURN RIGHT TO STANGER TAXI RANK TO DROP AND PICK PASSENGERS AND RETURN TO MAPHUMULO.				
12.3	KZPRERC2804576 - MAPHUMULO TO STANGER MAPHUMULO TAXI RANK TURN LEFT, PROCEED WITH D893 AND TURN RIGHT TO JOIN P711, PROCEED AND TURN RIGHT TO JOIN P549, PROCEED TO SITHUNDU SCHOOL TO PICK AND DROP AND TURN BACK USING THE SAME ROAD AND TURN LEFT D1632, PROCEED AND PICK AND DROP PASSENGERS AND TURN BACK USING THE SAME ROAD, TURN LEFT TO P549 AND TURN RIGHT TO JOIN P71 1, PROCEED TO PICK PASSENGERS AT DLAKATHI ALONG P711, TURN BACK AND PROCEED THEN TURN LEFT TO D893, PROCEED AND TURN LEFT TO R74, PROCEED AND TURN TO JOIN KING SHAKA, TURN LEFT TO GLEDOW MILL ROAD AND RIGHT TO BALCOMB STREET AND TURN RIGHT TO STANGER TAXI RANK TO DROP AND PICK PASSENGERS AND RETURN TO MAPHUMULO.				
12.4	KZPRERC2804625 - MAPHUMULO TO STANGER KZPRERC2804625 - MAPHUMULO TO STANGER FROM MAPHUMULO TAXI RANK ALONG DB93 AND PROCEED WITH DB93, TURN LEFT TO JOIN R74 TO GREYTOWN PASS KRANSKOP INTERSECTION, PROCEED AND TURN LEFT AND TURN RIGHT, PROCEED TO MATIMATOLO AND PICK UP AT BUSANE HIGH SCHOOL, PROCEED PASS MATIMATOLO PRIMARY, PROCEED WITH P549 (MATIMATOLO ROAD) VIKINDALAL VILLAGE PICK UP AT SITHUNDU, PROCEED AND TURN RIGHT THE P711, TURN RIGHT CROSS MVOTI RIVER, PICK UP ON D980 ZAMANTUNGWA TRADING STORE, HLALAKAHLE SCHOOL ZAKHELE, TURN LEFT TO ESIDUMBINI SCHOOL PICK AND DROP AND TURN BACK PROCEED AND TURN RIGHT TO JOIN D890, PROCEED AND TURN RIGHT AND PICK UP AT MVOZANE SCHOOL THEN BACK AND PROCEED ON THE ROAD AND TURN RIGHT JOIN D1530, PROCEED AND TURN RIGHT TO JOIN D5131 TO PICK AND DROP AT MUSHANE, PROCEED AND TURN LEFT TO JOIN P711, PICK AND DROP AT MTHANDENI, PROCEED AND PICK UP AT KWA GANI, PROCEED WITH P711 PASS GLENDALE DISTILLERY AND TURN LEFT TO JOIN P14, PROCEED AND PICK AND DROP AT MKHAMBENI AND PROCEED AND TURN RIGHT TO STANGER TAXI RANK TO DROP AND PICK PASSENGERS AND RETURN TO MAPHUMULO.				
12.5	KZPRERC2804674 - MAPHUMULO TO STANGER MAPHUMULO TAXI RANK TURN LEFT TO D983, THEN TURN RIGHT T SIPHAMANDLA PRIMARY SCHOOL, TURN BACK ON THE SAME ROUT D893 AND TURN RIGHT TO R74 PROCEED AND TURN TO JOIN KING AND TURN RIGHT TO STANGER TAXI RANK TO DROP AND PICK PAS	TE TO MAPHUML SHAKA, TURN L	JLO TAXI RANK ALONG D893 PICK AND DROP AND PROCEED WITH EFT TO GLEDOW MILL ROAD AND RIGHT TO BALCOMB STREET		
12.6	KZPRERC2804723 - MAPHUMULO TO STANGER MAPHUMULO TAXI RANK TURN LEFT TO JOIN D893, TURN RIGHT TC MAPHUMULO TAXI RANK USING THE SAME ROUTE ALONG D893, PII TURN TO JOIN KING SHAKA, TURN LEFT TO GLEDOW MILL ROAD AN DROP AND PICK PASSENGERS AND RETURN TO MAPHUMULO.	CK AND DROP A	ND PROCEED WITH D893 AND TURN RIGHT TO R74 PROCEED AND		
12.7	KZPRERC2804772 - MAPHUMULO TO STANGER MAPHUMULO TAXI RANK TURN LEFT TO JOIN 2083, PROCEED AND PICK AND DROP, PROCEED AND JOIN D137 PICK UP AND DROP, PI MABHOBHANE STORE, PROCEED AND TURN RIGHT TO JOIN D1537, TURN BACK USING THE SAME ROAD PICK AND DROP AT MAQUMBI RIGHT TO JOIN D131, PROCEED AND PICK AND DROP AT SAKHUM AND TURN TO JOIN KING SHAKA, TURN LEFT TO GLEDOW MILL RO/ TO DROP AND PICK PASSENGERS AND RETURN TO MAPHUMULO.	ROCEED AND TU , PROCEED AND PRIMARY SCHO UZI PRIRNARY A	JRN RIGHT TO JOIN D1533, PROCEED TO PICK AND DROP AT TURN RIGHT, THEN PICK AND DROP AT NSUNGWINI SCHOOL AND OL, PROCEED AND TURN RIGHT TO JOIN R74, PROCEED TURN ND TURN BACK USING D1531 AND TURN LEFT TO R74, PROCEED		

	transport Department: Transport Province of KwaZulu-Natal		GAZETTE LGKZNG35-2023-NOV REGION: ALL	
1)	Application Number: APP0166374	2)	Gazette Number: LGKZNG35-2023-NOV	
3)	Applicant: SE MLAMBO ID NO. 7406285903086 Association: UMZUMBE TAXI OWNERS ASSOCIATION	4)	Applicant Address: P.O BOX 31982 UMZUMBE	
5)	Existing Licence Holder: NOT APPLICABLE ID NO. NOT APPLICABLE	6)	4226 Existing Licence Holder Address: NOT APPLICABLE	
7)	Type of application: NEW OPERATING LICENCE	8)	Operating Licence Number: LGKZN1003001223	
9)	Vehicle Type: MINIBUS	-, 10)	1 X 15 (SEATED) + 0 (STANDING)	
11)	Region: UGU-OGWINI	,		
, 12.1	22063U22063V00165427 - UMZUMBE TO HIBBERDENE			
	EXIT 2 TO HIBBERDENE FROM UMZUMBE TAXI RANK TO ALL VILLAGES WITHIN UMZUMBE, N/ MORRISION,MSWILILI,PEAK,STORE,ODEKE,MAGOG,QWABE,MAHLAH DROP PASSENGERS AND EXIST TO DIFFERENT DESTINATION,PROC PROCEED STRAIGHT INTO BROOK STREET RANK NO 90. OFFLOAD /	LANE,KWAMDA EED WITH D15	AKA, TRIBIAL COURT, COMMUNITY HALL, KWAMADLALA, PICK AND 0 PASSING FAIRVIEW MISSION, TURN LEFT JOINING M4 TO DURBAN	
12.2	22063U220B5600165434 - UMZUMBE TO MAGISTRATE COURT EXIT 3 TO MAGISTRATE COURT FROM UMZUMBE TAXI RANK TO ALL VILLAGES WITHIN UMZUMBE, N/ MSWILILI,PEAK,STORE,ODEKE,MAGOG,QWABE,MAHLAHLANE,KWAAL PASSENGERS AND EXIST TO DIFFERENT DESTINATION.PROCEED W TURN LEFT OR RIGHT INTO MAGISTRATE COURT DROP,PICK AND RE	MDAKA,TRIBIAI ITH D150,PASS	L COURT, COMMUNITY HALL, KWAMADLALA, PICK AND DROP SING FAIRIEW MISSION TURN LEFT JOINING R102, ISIPHOFU ROAD	
	EXIT 4 TO UMZINTO FROM UMZUMBE TAXI RANK TO ALL VILLAGES WITHIN UMZUMBE, NAMES OF THE VILLAGES: KWAHLONGWA FAIRVIEW, MORRISION, MSWILIL,PEAK,STORE,ODEKE,MAGOG,QWABE,MAHLAHLANE,KWAAMDAKA,TRIBIAL COURT,COMMUNITY HALL,KWAMADLALA, PICK AND DROP PASSENG FAND EXIST TO DIFFERENT DESTINATION.PROCEED WITHIN D169 PASSING FAIRVIEW MISSION TURN LEFT JOINING R102 PROCEED STRAIGHT WITH R102 TURN RIGHT JOINING FREEWAY N2 NORTH,TURN LEFT UMZINTO NORTH R612,TURN LEFT INTO R612. UMZINTO NRTH PROCEED WITH R612, RIGHT INTO UMZINTO PASS SET OF ROBOTS TURN RIGHT INTO MAIN ROAD, RIGHT INTO UMZINTO TAXI RANK DROP OFF LOAD RETURN TO THE UMZUMBE ON THE SAME ROUTE.			
12.4	22063U22067A00165443 - UMZUMBE TO PORT SHEPSTONE EXIT 5 TO PORT SHEPSTONE. FROM UMZUMBE TAXI RANK TO ALL VILLAGES WITHIN UMZUMBE, NAMES OF THE VILLAGES: KWAHLONGWA FAIRVIEW, MORRISION, MSWILILI, PEAK, STORE, ODEKE, MAGOG, QWABE, MAHLAHLANE, KWAAMDAKA, TRIBIAL COURT, COMMUNITY HALL, KWAMADLALA, PICK AND DROP PASSENGERS AND EXIST TO DIFFERENT DESTINATION.PROCEED WITH D150 PASSING FAIRVIEW MISSION TURN RIGHT JOINING R102 PROCEED STRAIGHT, ROBOT TURN RIGHT IMMEDIATE LEFT. RIGHT STRAIGHT TO THE TAXI RANK OFF LOAD AND BACK TO UMZUMBE.			
12.5	22063U220B5700165444 - UMZUMBE TO WEMA			
	EXIT 6 TO WEMA FROM UMZUMBE TAXI RANK TO ALL VILLAGES WITHIN UMZUMBE, NAMES OF THE VILLAGES: KWAHLONGWA FAIRVIEW, MORRISION, MSWILILI, PEAK, STORE, ODEKE, MAGOG, QWABE, MAHLAHLANE, KWAAMDAKA, TRIBIAL COURT, COMMUNITY HALL, KWAMADLALA, PICK AND DROP PASSENGERS AND EXIST TO DIFFERENT DESTINATION, PROCEED WITH D150 PASSING FAIRVIEW MISSION TURN LEFT JOINING R102 PROCEED WITH R102, TURN RIGHT JOINING FREEWAY N2 NORTH, PROCEED STRAIGHT TURN AT ISIPINGO LEFT TO JOYNER ROAD AND AT INTERSECTION TURN LEFT INTO WEMA TAXI RANK OFFLOAD AND LOAD BACK TO UMZUMBE.			
12.6	22063U22067A00165445 - UMZUMBE TO PORT SHEPSTONE			
	EXIT 7 TO PORT SHEPSTONE FROM UMZUMBE TAXI RANK TO ALL VILLAGES WITHIN UMZUMBE, N/ MSWILILI, PEAK, STORE, ODEKE, MAGOG, QWABE, MAHLAHLANE, KWAAI PASSENGERS AND EXIST TO DIFFERENT DESTINATION. QWABE PRO TURN TO BATSTONES DRIFT CROSS UMZIMKHULU BRIDGE TURN LE PORT SHEPSTONE TAXI RANK.	MDAKA, TRIBIAI	L COURT,COMMUNITY HALL,KWAMADLALA, PICK AND DROP 95 PASS ASSISI CLINIC STRAIGHT TO OSHABENI AND TAKE RIGHT	
12.7	22063U2206LS10165446 - UMZUMBE TO DURBAN AND WEMA			
	ALTERNATIVE EXIT. FROM UMZUMBE JOINING FREEWAY TO DURBAN AND WEMAFROM U VILLAGES: KWAHLONGWA FAIRVIEW, MORRISION, MSWILILI,PEAK,S' COURT,COMMUNITY HALL, KWAMADLALA, PICK AND DROP PASSENG LOISIANA ROAD PROCEED WITH LOISIANA INTERSECTION TURN LEF UMTENTWENI JOIN FREEWAY N2 AND PROCEED TO NORMAL DESCF	TORE, ODEKE, M BERS AND EXIS	IAGOG,QWABE,MAHLAHLANE,KWAAMDAKA,TRIBIAL T TO DIFFERENT DESTINATION.PROCEED WITH D195, RIGHT LEFT INTO FREEWAY N2 NORTH PASS TOLLGATE CALLED	
12.8	22063U22067A00165459 - UMZUMBE QWABE TO PORT SHEPSTONE			
	ALTERNATIVE EXIT. FROM UMZUMBE, QWABE TO PORT SHEPSTONEFROM UMZUMBE TA KWAHLONGWA FAIRVIEW, MORRISION, MSWILILI,PEAK,STORE,ODEK HALL,KWAMADLALA, PICK AND DROP PASSENGERS AND EXIST TO D PROCEED LOUISIANA INTERSECTION CROSS ST FAITS ROAD TO BA JOIN NELSON MANDELA DRIVE AND PROCEED TO PORT SHEPSTON	(E,MAGOG,QW) DIFFERENT DES TSTONES DRIF	ABE,MAHLAHLANE,KWAAMDAKA,TRIBIAL COURT,COMMUNITY STINATION.PROCEED WITH D195 RIGHT TO LOISIANA ROAD	



Department: Transport Province of KwaZulu-Natal GAZETTE

LGKZNG35-2023-NOV

REGION: ALL

12.9 22063U2206LS10165425 - UMZUMBE TO DURBAN

EXIT 1 TO DURBAN:

EXIT 1 TO DURBAN: FROM UMZUMBE TAXI RANK TO ALL VILLAGES WITHIN UMZUMBE, NAMES OF THE VILLAGES: KWAHLONGWA FAIRVIEW, MORRISION, MSWILILI,PEAK,STORE,ODEKE,MAGOG,QWABE,MAHLAHLANE,KWAAMDAKA,TRIBIAL COURT,COMMUNITY HALL,KWAMADLALA, PICK AND DROP PASSENGERS AND EXIST TO DIFFERENT DESTINATION.PROCEED TO D150 PASSING FAIRVIEW MISSION,TURN LEFT JOINING R102 PROCEED WITH R102 TURN RIGHT JOINING FREEWAY N2 NORTH,TURN LEFT EXIT 51 JOINING MA TO DURBAN PROCEED STRAIGHT INTO BROOK STREET RANK NO 9 OFF LOAD AND LOAD PASSENGERS AND RETURN TO UMZUMBE RANK REVERSE ORDER.

		transport Department: Transport Province of KwaZulu-Natal		GAZETTE LGKZNG35-2023-NOV REGION: ALL
1)	Application Nur	nber: APP0166558	2)	Gazette Number: LGKZNG35-2023-NOV
3)	Applicant: BP M ID NO. 62031604 Association: VU		4)	Applicant Address: P.O BOX 1338 SCOTTSBURGH 4180
5)	Existing Licenc ID NO. 5705255	e Holder: FJ MNGUNI 257080	6)	Existing Licence Holder Address: PO BOX 204 UMZINTO UMZINTO KWA-ZULU NATAL 4200
7)	Type of applicat	tion: DECEASED TRANSFER AND NEW OPERATING	8)	Operating Licence Number: LKNKZN0117314
9) 11)	Vehicle Type: M Region: UGU-O		10)	1 X 9-16 (SEATED) + 0 (STANDING)
12.1	2206SW21004R0	00055270 - UMKOMAAS TO DURBAN		
	CONTINUE AND	I RANK IN UMKOMAAS DRIVE ALONG PATTERSON STREET B TURN RIGHT INTO R102 FROM SCOTTBURGH, AND PROCED D P491 WHICH LEADS TO N2 FREEWAY TOWARDS NORTH.		IG HARVEY ROAD TURN LEFT INTO MOODIE STREET THEN IGHT ALONG R102 NORTH PASSING IIFRACOMBE, AND EITHER
	ALTERNATIVEL	Υ.		
	RIGHT INTO N2 PASSENGERS A	ON RAMP PROCEED ALONG N2 FREEWAY THEN LEFT INTO AT A DESIGNATED AREA DRIVE BACK TO N2 FREEWAY NORT FT AGAIN INTO ADAMS ROAD IN AMANZIMTOTI. TURN RIGHT	SEADO	NG R102. TURN LEFT INTO R603 (KINGSWAY/WINKLESPRUIT) AND DNE ROAD DOONSIDE OFF RAMP AFTER SETTING DOWN 8. TURN LEFT INTO ADAMS ROAD OFF RAMP AND LEFT INTO LEWIS INGSWAY R102 AND LEFT INTO ADAMS ROAD AND THEN DRIVE
	ALTERNATIVEL	Υ,		
	HEATHER ROAD	D AND LEFT AGAIN INTO DICKENS ROAD THEN RIGHT INTO N ARRIVAL AT PROSPECTON TURN LEFT INTO JOYNER ROAD I M35 AND THEN TURN RIGHT INTO PROSPECTON ROAD THEI	N2 FREE BECOM	NG JEFFELS ROAD AND PROCEED ALONG THEN TURN RIGHT INTO
	ALTERNATIVEL	Υ.		
		O PROSPECTON ROAD AND RIGHT INTO OLD MAIN ROAD AN TH COAST ROAD TOWARDS MEREBANK THEN DURBAN.	ID RIGH	T INTO PRINCE MCWAYIZENI DRIVE. TURN RIGHT INTO M30 THEN
	ALTERNATEVELY,			
	JOIN M4 INKOSI	ALBERT LUTHULI AND CONTINUE DRIVING ALONG M4, OR T	URN LE	EN LEFT INTO R102 TOWARDS DURBAN. PROCEED ALONG AND FT INTO AN OFF RAMP NEAR CLAIRWOOD HORSE RACE COURSE AST ROAD THEN CARRY ON ALONG R102 SOUTH COAST ROAD.
	ALTERNATIVEL	Υ,		
	INTO BALFOR R R102 EITHER.	OAD BECOMING JACOBS ROAD THEN RIGHT INTO M4 ON RA	AMP AN	I ALBERT OR PRECEED ALONG QUALITY STREET THEN TURN LEFT D DRIVE ALONG TOWARDS DURBAN. ALONG SOUTH COAST ROAD RECTION AND PROCEED ALONG R102N BECOMING UMBILO ROAD
	AND FINALLY TU (B) PROCEED A (C)LEFT INTO M PARAGRAPH 9A	JRN RIGHT INTO BEREA AND JOIN WEST STREET IND JOIN WISLEY ROAD TOWARDS MAYDON WARF THEN JO 7 RIGHT ON MS TOWARDS UMBILO DIRECTION AGAIN INTO 1 0 ABOVE.	IN MYD	ON ROAD AND TURN LEFT INTO M11 / MOORE ROAD.
12.2	22067422066V10	0055288 - TSHEKOMBE TO UMZINTO		
	UNMARKED RO RANK THEN DR PF P197/3 AND I	IVE ALONG ROAD NUMBER P77/0 AND JOIN ROAD NUMBER I	ROAD N P197/3 V MZINTC	UMBER P77 AND PICK-UP PASSENGERS AT EMSAHWENI TAXI VHICH LEADS TO AMANDAWE JUCTION TAXI RANK AT THE CORNER . DRIVE ALONG P197 /3 BECOMING MAIN ROAD IN UMZINTO AND
	REVERSE ROUT	ſE.		
	FROM UMZINTC ROUTE.	TAXI RANK TURN RIGHT INTO MAIN ROAD BECOMING ROAD		ER P197 /3 THEN DRIVE BACKWARDS USING THE SAME FORWARD
12.3	2206SL2206LS1	0055295 - AMANDAWE TO DURBAN		
	FROM AMANDA		N LEFT I	NTO N2 FREEWAY TOWARDS NORTH AND DRIVE ALONG AS
		WE JUNCTION TAXI RANK PROCEED ALONG ROAD NUMBER TH AND THEN PROCEED AS STATED IN ROUTE 1.	P197 / 3	3 TURN RIGHT INTO ROAD NUMBER P78 THEN LEFT INTO N2
	DROM AMANDA		R P197/ 3	DRIVE STRAIGHT AND AFTER PASSING SAPPI THEN MAGABHENI



transport Department: Transport

GAZETTE

LGKZNG35-2023-NOV

REGION: ALL

12.4 2206SL2206LS10055308 - AMANDAWE TO DURBAN

FROM AMANDAWE JUCTION TAXI RANK PROCEED ALONG P188 BECOMING R102 SCOTTSBURGH DIRECTION TURN LEFT INTO R102 UMKOMAAS PROCEED ALONG R102 PASSING IIFRACOMBE THEN DRIVE TO THE DESTINATION POINTS USING THE SAME FORWARD ROUTE IN 1 ABOVE.

ALTERNATIVELY.

FROM AMANDAWE JUCTION TAXI RANK PROCEED ALONG P197/3 TURN RIGHT INTO P78 THEN LEFT INTO N2 FREEWAY NORTH AND DRIVE ALONG AS STATED ABOVE IN ROUTE 1 CARRY ON WITH P78 BECOMING MACLEAN STREET THEN TURN RIGHT INTO PATTERSON STREET BECOMING HARVEY STREET, TURN LEFT INTO MOODIE STREET THE RIGHT INTO R102 FROM SCOTTBURGH. AFTER PASSING IIFRACOMBE THEN UMGABABA CONTINUED ALONG AND FOLLOW THE SAME FORWARD ROUTE IN 1 ABOVE. REVERSE ROUTE FROM RANK NUMBER 68A IN DURBAN FOLLOW THE REVERSE ROUTE AS STATED IN 1 ABOVE THEN ALONG N2 FREEWAY EITHER TAKE AN OFF RAMP AT UMKOMAAS AND JOIN P78 THEN DRIVE BACKWARDS USING THE SAME FORWARD ROUTE IN REVERSE TO THE STARTING POINT OR TURN LEFT INTO R102 SCOTTBURGH THEN RIGHT INTO P188 AND DRIVE BACK TO THE STARTING POINT.

		transport Department: Transport Province of KwaZulu-Natal		GAZETTE LGKZNG35-2023-NOV REGION: ALL
1)	Application Nun	nber: APP0165389	2)	Gazette Number: LGKZNG35-2023-NOV
3)	Applicant: NE N ID NO. 70040755 Association: NC	515085	4)	Applicant Address: PO BOX 454 SCOTTBURG 4180
5)	Existing Licence ID NO. NOT APP	e Holder: NOT APPLICABLE LICABLE	6)	Existing Licence Holder Address: NOT APPLICABLE
7)	Type of applicat	ion: NEW OPERATING LICENCE	8)	Operating Licence Number: NOTAVAILABLE
9)	Vehicle Type: M	INIBUS	10)	1 X 15 (SEATED) + 0 (STANDING)
11)	Region: UGU-O	GWINI		
12.1	HOUSE NO 4513 DEPART FROM NOUBERLO MAP LWAZI BHENGU AT THEIR RESID MKHIZE'S HOUS I THEN PICK UP EXIT AT PARK R SCOTTBURGH F PAST ESKOM OT NGCOBO, ZEWA DROP UP SNOKI COLLECT SCHO PAFKR SCHOOL PARK RYNIE, CHO N2 FREEWAY, D	HUMULO IN MY RESIDENCE AS NEIGHBOURS, I DRIVE AI & PHUMELELE BHENGU AT THEIR HOME, TURN AROUND ENCE AT THE GATE, PROCEED ALONG P77 AT UEC CHU E WITH ZEWANDE HLATSHAYO, TURN RIGHT TO P188 M/ SNOKUHLE KHATI AT HER HOME AT SISONKE AVENUE, I YNIE TURN OFF, TURN LEFT TO R102 MIAN ROAD PAST S RIMARY GATE AND DROP LWAZI BHENGU, PHUMELELE I FICES TURN LEFT TO CONVENT AND STOP AT ST FRAN. NDE HLATSHAYO, TRAVEL ALONG R512 TOWARDS UMZI UHLE KHATI, LWAZI BHENGU, AMAHLE LUTHINGO & NQU LARS AFTER SCHOOL HOURS. HOURS I DRIVE TO COLLECT SCHOLARS AT UMZINTO S ROSS N2 HIGHWAY, CROSS THE R102 AND R612 INTERSE DL TRAVEL TO GALAWAY ROAD TO PICK UP SCHOLARS	IO MANDAW LONG P188 AT BOSS Z RCH TO DR AIN NEXT TC DRIVE ALON COTTBURC BHENGU, M CIS PRIMAR NTO CROSS BEKLO MAF ECONDARY CCTION ROBE AT SCOTTB P188 DRIVE	VE LOCATION & PICK UP MELOKHULE NGWANE, AMAHLE ZONDI & TURN LEFT TO P77 MAIN RAD TO PICK UP ALWANDE BHENGU, IONKE CAR WASH TO AMAHLE LUTHINGO & LWANDE BHENGU, IONKE CAR WASH TO AMAHLE LUTHINGO & LWANDLE LUTHINGO IVE PICK UP KWANELE NGCOBO AND EMIHLE NGCOBO AT OLA STORE DRIVE TO PICK UP NICOLE FYN AT THE FATE HOME, IG P188 MAIN ROAD TURN RIGHT TO N2 SOUTH HIGHWAY AND 3H MALL TURN RIGHT TO GALAWAY STREET AND STOP AT ASISIPHO MBHELE AND NICOLE FYN, PROCEED BACK TO R1-02 RY TO DROP MELOKHULE NCWANE, AMAHLE LUTHINGO, EMIHLE S N2 HIGHWAY, PROCEED TO UMZINTO SECONDARY SCHOOL TO "HUMULO, PARK MY VEHICLE AT UMZINTO TOWN TO WAIT TO "AND ROSEVILLE, DRIVE ALONG R612 TOWARDS THE EAST TO 30TS TURN LEFT CONVENT ROAD PICK UP THE SCHOLARS AT ST URGH PRIMARY SCHOOL, RETURN TO R102 TURN TO R612 TO THE TO WARD P77 TO DROP SCHOLARS AT THEIR RESIDENCE, DRIVE

	transport Department: Transport Province of KwaZulu-Natal		GAZETTE LGKZNG35-2023-NOV REGION: ALL				
1)	Application Number: APP0166487	2)	Gazette Number: LGKZNG35-2023-NOV				
3)	Applicant: J QUMBISA ID NO. 6809030695082 Association: IZINGOLWENI TAXI OWNERS ASSOCIATION	4)	Applicant Address: P.O BOX 284 IZINGOLWENI 4260				
5)	Existing Licence Holder: EN MVUNDLA ID NO. 6512310664089	6)	Existing Licence Holder Address: PO BOX 42 IZINGOLWENI 4260				
7)	Type of application: NORMAL TRANSFER	8)	Operating Licence Number: LGKZN1003000590				
9)	Vehicle Type: MINIBUS	10)	1 X 15 (SEATED) + 0 (STANDING)				
11)	Region: UGU-OGWINI						
12.1	21008S21008S00050687 - IZINGOLWENI TO EDEN STORE						
	FROM IZINGOLWENI TAXI RANK TAKE P284 TO EDEN STORE APPROV REVERSE.	VED TAXI RANK	COFFLOAD, LOAD AND RETURN ALONG THE FORWARD ROUTE IN				
12.2	21008S21008S00050736 - IZINGOLWENI TO ORIBI FLATS						
	FROM IZINGOLWENI TAXI RANK TURN TO N2-22 ORIBI FLATS AND RE	TURN ALONG	THE SAME ROUTE.				
12.3	21008S2100HE10050765 - IZINGOLWENI TO PORT SHEPSTONE TAXI F FROM IZINGOLWENI TAXI RANK TAKE P284, THEN TURN LEFT TO N2 THE SAME ROUTE.		THROUGH TO PORT SHEPSTONE TAXI RANK AND RETURN ALONG				
12.4	21008S21008S00050769 - IZINGOLWENI TO THONJENI / MAHLABATHINI.						
	FROM IZINGOLWENI TAXI RANK, TURN LEFT TO N2-22, TURN RIGHT TO D860 TO THONJENI / MAHLABATHINI AND RETURN ALONG THE SAME ROUTE.						
12.5	21008S21008S00050773 - IZINGOLWENI TO THUNGWA TAXI RANK.						
	FROM IZINGOLWENI TAXI RANK TURN LEFT TO N2-22, TURN RIGHT T FORWARD ROUTE IN REVERSE.	O D1084 TO TH	HUNGWA TAXI RANK. OFFLOAD, LOAD AND RETURN ALONG THE				
12.6	2209WC2209WC00050609 - IZINGOLWENI TO GCILIMA BAMBULA						
	FROM APPROVED TAXI RANK IN IZINGOLWENI, INTO P284. PROCEEL P732 ROAD TO GCILIMA TAXI RANK, OFFLOAD, LOAD AND RETURN A						
12.7	22064C2206LS10050681 - IZINGOLWENI TO CHIBINI						
	FROM APPROVED TAXI RANK IN IZINGOLWENI TURN RIGHT INTO P28 RETURN ALONG THE FORWARD ROUTE IN REVERSE.	84,INTO N2,TUF	RN LEFT INTO P58, TO CHIBINI TAXI RANK. OFF LOAD, LOAD AND				
12.8	21008S21004R10050684 - IZINGOLWENI TO DURBAN						
	FROM APPROVED TAXI RANK IN IZINGOLWENI, TURN LEFT INTO N2- RANK. OFFLOAD, LOAD AND RETURN ALONG THE FORWARD ROUTE		LEFT INTO M4. PROCEED ALONG M4 TO DURBAN APPROVED TAXI				
12.9	21008S21008S00050709 - IZINGOLWENI RURAL TO HARDING	21008S21008S00050709 - IZINGOLWENI RURAL TO HARDING					
	FROM IZINGOLWENI TAXI RANK TURN LEFT TO N2-22.PROCEED ALO FORWARD ROUTE IN REVERSE.	NG N2-22 INTO	HARDING TAXI RANK.OFFLOAD, LOAD AND RETURN ALONG THE				
12.10	21008S21008S00050719 - IZINGOLWENI TO MARGATE						
	FROM IZINGOLWENI TAXI RANK TAKE P284 AND TURN LEFT TO P732 ROUTE.	AND STRAIGH	T TO MARGATE TAXI RANK AND RETURN ALONG THE SAME				

		transport Department: Transport Province of KwaZulu-Natal		GAZETTE LGKZNG35-2023-NOV REGION: ALL
1)	Application Nur	nber: APP0166563	2)	Gazette Number: LGKZNG35-2023-NOV
3)	Applicant: BP M ID NO. 62031604 Association: VL		4)	Applicant Address: P.O BOX 1338 SCOTTSBURGH 4180
5)	Existing Licenc ID NO. 5705255	e Holder: FJ MNGUNI 257080	6)	Existing Licence Holder Address: PO BOX 204 UMZINTO UMZINTO KWA-ZULU NATAL 4200
7)	Type of applicate LICENCE	tion: DECEASED TRANSFER AND NEW OPERATING	8)	Operating Licence Number: LKNKZN0117313
9)	Vehicle Type: M	IINIBUS TAXI	10)	1 X 9-16 (SEATED) + 0 (STANDING)
11)	Region: UGU-O	GWINI		
12.1	2206SL2206LS10055295 - AMANDAWE TO DURBAN FROM AMANDAWE JUCTION TAXI RANK PROCEED ALONG R102 / P188 TURN LEFT INTO N2 FREEWAY TOWARDS NORTH AND DRIVE ALONG AS STATED ABOVE IN ROUTE 1. ALTERNATIVELY: FROM AMANDAWE JUNCTION TAXI RANK PROCEED ALONG ROAD NUMBER P197 / 3 TURN RIGHT INTO ROAD NUMBER P78 THEN LEFT INTO N2 FREEWAY NORTH AND THEN PROCEED AS STATED IN ROUTE 1. ALTERNATIVELY: DROM AMANDAWE JUNCTION TAXI RANK PROCEED ALONG ROAD NUMBER P197/ 3 DRIVE STRAIGHT AND AFTER PASSING SAPPI THEN MAGABHENI AND TURN RIGHT AND JOIN N2 FREEWAY NORTH.			

		transport		GAZETTE	
9		Department:		LGKZNG35-2023-NOV	
Ę		Transport Province of KwaZulu-Natal		REGION: ALL	
1)	Application Nur	nber: APP0165094	2)	Gazette Number: LGKZNG35-2023-NOV	
3)	Applicant: MP C ID NO. 8112295: Association: UN		4)	Applicant Address: PO BOX 35945 UMZINTO 4200	
5)	Existing Licenc ID NO. NOT APP	e Holder: NOT APPLICABLE PLICABLE	6)	Existing Licence Holder Address: NOT APPLICABLE	
7)	Type of applicat	tion: NEW OPERATING LICENCE	8)	Operating Licence Number: LGKZN1003000374	
9)	Vehicle Type: M	INIBUS	10)	1 X 15 (SEATED) + 0 (STANDING)	
11)	Region: UGU-O	GWINI			
12.1	2209WC2209WC	00053649 - UMZINTO TO GHANDINAGER			
	FROM UMZINTO TAXI RANK, TURN RIGHT INTO UMZINTO OLD MAIN ROAD (P197/1), TURN LEFT INTO UNNAMED ROAD TO RIVERSIDE PARK. DROP OF AND PICK UP AT THE PARKING AREA ALONG THE UNNAMED ROAD AT RIVERSIDE PARK. TURN RIGHT BACK INTO UNNAMED ROAD AND TURN LEFT INTO OLD MAIN ROAD P197/1, DROP OFF AND PICK UP AT TEMPLE ROAD TURN OFF ALONG THE SAME OLD MAIN ROAD, DROP OFF AND PICK UP AT HAZELWOOD STORE PROCEED ALONG OLD MAIN ROAD, TURN RIGHT INTO FLAMINGO ROAD LEADING TO GHANDINAGER TOWNSHIP, DROP OFF AN PICK UP AT THE INTERSECTION OF NIGHTINGALE ROAD, DROP OFF AND PICK UP AT INTERSECTION OF NIGHTINGALE AND PELICAN ROAD, TURN RIGHT INTO FALCON ROAD DROP OFF AND PICK UP AT INTERSECTION OF FALCON ROAD, DROP OFF AND PICK UP AT THE INTERSECTION OF NIGHTINGALE ROAD, DROP OFF AND PICK UP AT INTERSECTION OF NIGHTINGALE AND PELICAN ROAD, TURN RIGHT INTO FALCON ROAD, TURN LEFT INTO NIGHTINGALE ROAD, TURN RIGHT INTO FLAMINGO ROAD D, DROP OFF AND PICK AT THE INTERSECTION OF FLAMINGO AND P197/1 (UMZINTO OLD MAIN ROAD), TURN RIGHT INTO P197/1 DROP OFF AND PICK UP AT THAZELWOOD STORE, DROP OFF AND PICK UP AT HEAD P17/1 (UMZINTO OLD MAIN ROAD), TURN LEFT INTO P197/1 DROP OFF AND PICK UP AT HAZELWOOD STORE, DROP OFF AND PICK UP AT TURN OFF INTO LEFT INTO DIATINGALE ROAD P197/1 DROP OFF AND PICK UP AT TURN OFF TO RIVERSIDE PARK PROCEEL ALONG THE SAME ROAD AND TURN LEFT INTO UMZINTO TAXI RANK AND DROP PASSENGERS.				
12.2	2209WC2209WC (FORWARD JOU	00053651 - 4. UMZINTO TO MALANGENI AREA RNEY)			
	DEPART FROM THE UMZINTO TAXI RANK, TURN LEFT INTO THE UMZINTO OLD MAIN ROAD, DROP OFF AND PICK UP PASSENGERS AT STANDARD ANI FIRST NATIONAL BANKS, TURN LEFT INTO ESPERANZA SEZELA ROAD, DROP AND PICK UP PASSENGERS AT UMZINTO STATION, PROCEED ALONG THE SAME ROAD, DROP AND PICK UP PASSENGERS AT ESPERANZA OLD MILL, DROP AND PICK UP PASSENGERS AT DRIFT STORE, PROCEED ALONG THE SAME ROAD, DROP AND PICK UP PASSENGERS AT DI3 INTERSECTION (PLANGWENI) PROCEED ALONG THE SAME ROAD, DROP AND PICK UP PASSENGERS AT EZIMANGWENI, DROP OFF AND PICK UP PASSENGERS AT BENEVA INTERSECTION, DROP AND PICK UP PASSENGERS AT AMAHLUBI STORE (KWAHLANTI), DROP OFF AND PICK UP PASSENGERS AT BENEVA INTERSECTION, DROP AND PICK UP PASSENGERS AT AMAHLUBI STORE (KWAHLANTI), DROP OFF AND PICK UP PASSENGERS AT KUAJIJI INTERSECTION, DROP AND PICK UP PASSENGERS AT NDLOVINI, DROP OFF AND PICK UP PASSENGERS AT GLIBENI INTERSECTION, DROP OFF AND PICK UP PASSENGERS AT SHABALALA POINT, PROCEED ALONG R102, DROP OFF AND PICK UP PASSENGERS AT GLIBENI INTERSECTION, DROP OFF AND PICK UP PASSENGERS AT SHABALALA POINT, PROCEED ALONG R102, DROP OFF AND PICK UP AT SWASHANGE LOADING ZONE, PROCEED OFF AND PICK UP AT THE D13 ROAD INTERSECTION, TURN LEFT INTO D13. DROP OFF AND PICK UP AT KWASHANGE LOADING ZONE, PROCEED ALONG D13 ROAD, DROP OFF AND PICK UP AT NKOMBO INTERSECTION THEN TURN RIGHT INTO AN UNNAMED ROAD, PROCEED ALONG THE SAME ROAD, DROP OFF AND PICK UP AT KWAMNGOMA TURN RIGHT INTO D13 ROAD. PROCEED ALONG THE SAME ROAD, DROP OFF AND DICK UP AT KWASHANGE INTO AN UNNAMED ROAD, DROP OFF AND PICK UP AT KWAMNGOMA TURN RIGHT INTO D13 ROAD. PROCEED ALONG THE SAME ROAD, DROP OFF AND PICK UP AT KWAMNASITHELA, TURN LEFT INTO D BENEVA COMPOUND, DROP OFF AND PICK UP AT MAGUNDENYANA, DROP OFF AND PICK UP AT KWAMTHIYANE. PROCEED ALONG THE UNNAMED ROAD. DROP OFF AND PICK UP AT KWAMASITHELA, TURN LEFT INTO BENEVA COMPOUND, DROP OFF AND PICK UP AT MAGUNDENYANA, DROP OFF AND PICK UP AT KWAMTHIYANE. PROCEED ALONG THE UNNAMED ROAD. DROP OFF AND PICK UP AT KWAMASITHELA, TURN LE				
12.3		00053658 - UMZINTO TO DUMISA.			
	FORWARD JOURNEY. FROM UMZINTO TAXI RANK, TURN RIGHT INTO UMZINTO OLD MAIN, TURN LEFT INTO RIVERSIDE PARK, DROP OFF AND PICK UP PASSENGERS AT THE PARKING AREA, PROCEED TO THE UMZINTO OLD MAIN ROAD AND TURN LEFT, ALONG THE MAIN ROAD, DROP OFF AND PICK UP PASSENGERS AT TEMPLE ROAD, DROP OFF AND PICK UP PASSENGERS AT HAZELWOOD STORE, PROCEED ALONG THE COLD MAIN ROAD, TURN LEFT INTO DI53 ROAD, PROCEED ALONG THE D153 ROAD, THEN DROP OFF AND PICK UP AT KARIMS, PROCEED ALONG THE COLD MAIN ROAD, TURN LEFT INTO DI53 ROAD, PROCEED ALONG THE D153 ROAD, THEN DROP OFF AND PICK UP AT KARIMS, PROCEED ALONG D153 ROAD, DROP OFF AND PICK UP AT OQALWENI, PROCEED ALONG THE D153 ROAD THEN DROP OFF AND PICK UP PASSENGERS AT GODENI, DROP OFF AND PICK UP PASSENGERS AT MALUNGISA, DROP OFF AND PICK UP PASSENGERS AT KWAMANAYA, PROCEED ALONG THE SAME D153, DROP OFF AND PICK UP AT WAM AKAHANYA, PROCEED ALONG THE SAME D153, DROP OFF AND PICK UP AT OQALWENI, PROCEED ALONG THE D150 ROAD, DROP OFF AND PICK UP AT WAMATOBELA STORE, DROP OFF AND PICK UP PASSENGERS AT KWAMVUBU ESIQIWINI, PROCEED ON THE SAME ROAD, DROP OFF AND PICK UP PASSENGERS AT KWADUMISA ERINGINI.				
	FORWARD JOUI	RNEY.			
	PROCEED ALON PASSENGERS A ALONG THE SAI KWAMALUNGIS, ROAD (D153), TU SAME ROAD, PI	IG THE SAME ROAD, PICK UP AND DROP OFF PASSEI T KWANGCOBO STORE, PROCEED ALONG THE SAME ME ROAD, PICK UP AND DROP OFF PASSENGERS AT A, PROCEED PICK UP AND DROP OFF AT OQALWENI, JRN RIGHT INTO UMZINTO OLD MAIN ROAD, PICK UP CK UP AND DROP OFF PASSENGERS AT TEMPLE ROA	NGERS AT KW/ E ROAD, PICK L KWAMAKHANY PROCEED ANE AND DROP OF AD, PROCEED /	3 D153 ROAD, PICK UP AND DROP AT KWAMBULU ESIQIWINI, NNTOBELA STORE PROCEED, PICK UP AND DROP OFF JP AND DROP OFF PASSENGERS AT EDIPHWINI RANK, PROCEED A, PROCEED PICK UP AND DROP OFF PASSENGERS AT J PICK PASSENGERS AT KARIMS, PROCEED ALONG THE SAME F PASSENGERS AT HAZELWOOD STORE, PROCEED ALONG THE ALONG THE OLD MAIN ROAD, TURN RIGHT INTO RIVERSIDE PARK O OLD MAIN ROAD, TURN LEFT INTO UMZINTO TAXI RANK.	

		transport		CAZETTE
245				GAZETTE
Sh		Department: Transport		LGKZNG35-2023-NOV
-	ALL AND A	Province of KwaZulu-Nata	I	REGION: ALL
12.4	2209WC22067A1	0053656 - 9. UMZINTO TO PORT SHEP	STONE	
	BOUNDARY, TUI MISSION UMZUN INTERSECTION	RN LEFT INTO R102, DROP OFF ONLY . /IBE ROAD, DROP OFF ONLY AT THE IN AND R102, DROP OFF ONLY AT SOUTH	IN ROAD, TURN LEFT INTO ESPERANZA TO SEZEL AT HIBBERDENE ALONG R102, DROP OFF ONLY, A TIERSECTION OF R102 AND UMZUMBE STATION R I PORT, TURN OFF ALONG R102, DROP OFF ONLY ELA DRIVE, TURN RIGHT INTO RYDER ROAD, PRO	AT THE INTERSECTION OF R102 PAIRVIEW ROAD, DROP OFF MELVILLE ROAD AT THE SEA PARK ALONG R102, TURN RIGHT
	RETURN JOURN	EY.		
	INTO COLLEY S LEFT INTO ESPE SHABALALA, DR	IREET, TURN LEFT INTO BAZLEY STRI RANZA SEZELA RAOD, DROP OF AT E	DAD, TURN LEFT INTO SHEPSTONE STREET, TURN EET, LEFT AGAIN INTO R102, TURN RIGHT AGAIN II URTON INTERSECTION OF ESPERANZA SEZELA A WAJIJI JUNCTION, TURN RIGHT INTO UMZINTO OL INK AND OFF LOAD PASSENGERS.	N N2 FREEWAY NORTH BOUNDARY, TURN AND R102, DROP OFF AT KWA NYUSWA AT
12.5	2209WC21004R0	0053648 - UMZINTO TO DURBAN		
	R6129 (PARK RY INTO JEFFELS R INTO PRINCE MU MANGOSUTHU H S.J.SMITH HOST COAST ROAD, T PROCEED ALON	INE IXOPO ROAD), TÜRN LEFT INTO R IOAD, DROP OFF POINT AT THE INTER VMAYIZENI DRICE, DROP OFF POINT E IIGHWAY, DROP OFF POINT AT THE U EL ENTRANCE, PROCEED ALONG THE HEN TURN LEFT INTO EDWIN SWALES	UMZINTO OLD MAIN ROAD, TURN LEFT INTO PAR 104, THEN INTO N2 FREEWAY NORTH BOUND, TU SECTION OF PROSPECTION ROAD, TURN RIGHT I ZIMBUZINI TAXI RANK, PROCEED ALONG PRINCE MLAZI TEHUIS HOTEL ENTRANCE, PROCEED ALO SOUTH COAST, DROP OFF POINT AT MEREBANK VC DRIVE, PROCEED TO UMBILO ROAD DROP OF NTO GALE STREET, TURN LEFT INTO WARWICK AN	RN LEFT INTO JOYNER ROAD, TURN RIGHT NTO OLD SOUTH COAST ROAD, TURN LEFT MCWAYJZENI DRIVE, TURN RIGHT INTO NG SOUTH COAST ROAD, DROP OFF POINT AT : RAILWAY STATION, PROCEED ALONG SOUTH F POINT AT KING EDWARD ENTRANCE,
	(RETURN JOURI	NEY)		
	INTERSECTION LEFT INTO THE RIGHT INTO R61	WITH SMITH STREET, TURN RIGHT IN R100, TURN RIGHT INTO R120, DROP (2, DROP OFF AND PICK UP AT UMZINT	ENUE, DURBAN, TURN LEFT INTO WEST STREET, T TO SOUTHERN FREEWAY (MA), LEFT INTO THE N2 DFF POINT AT THE GJ CROOKES HOSPITAL ENTRA O PRISON ENTRANCE, TURN RIGHT INTO PARK R O TAXI RANK AND OFF LOAD THE PASSENGERS.	SOUTH BOUND, PROCEED STRAIGHT, TURN ANCE, PROCEED ALONG THE R102, TURN
12.6	DEPART FROM I D13 ROAD, PRO ENTRANCE, PRO KELSO CLINIC S SAME ROAD AT RIGHT INTO R10 HOLIDAY RESOR	CEED, TURN LEFT INTO R102, DROP C CCEED AT TEA GARDEN, DROP OFF AI HELTER, PROCEED AND TURN RIGHT HAPPY WANDERERS CARAVAN PARK 2, DROP OFF AND PICK UP AT ABRAM	INTO OLD MAIN ROAD, TURN LEFT INTO ESPERAN FF AND PICK UP AT SELBOURNE HOTEL GOLF OL ND PICK UP AT AIRES NURSERY TURN OFF. PROC INTO KELSO STATION ROAD, DROP OFF AND PICI CIRCLE, DROP OFF AND PICK UP PASSENGERS, T S FARM, TURN OFF. PROCEED ALONG R102, DRO P AT HALFWAY SERVICE STATION, PROCEED RIGI 3S	UB, DROP AND PICK UP AT UMDONI PARK EED ALONG R102, DROP OFF AND PICK UP AT K UP AT THE STATION, PROCEED ALONG THE TURN BACK ALONG STATION ROAD, TURN P OFF AND PICK UP AT ELLINGHAM ESTATE
	INTO R102, DRO STATION ROAD, PASSENGERS A NKOMBO POINT	PARK RYNIE STATION, TURN LEFT INT P OFF AND PICK UP PASSENGERS AT TURN OFF PROCEED ALONG R102, D T PENNINGTON TEA GARDENS, TURN	O R612, DROP OFF AND PICK UP PASSENGERS, A ABRAMS FARMS, PROCEED ALONG R102, DROP O ROP OFF AND PICK UP PASSENGERS AT THE CLIN OFF, PROCEED, TURN RIGHT INTO D13 ROAD, DI ERSECTION, TURN RIGHT INTO SEZELA ESPERAN I RANK	OFF AND PICK UP PASSENGERS AT KELSO NIC SHELTER, DROP OFF AND PICK UP ROP OFF AND PICK UP PASSENGERS AT
12.7	2209WC2209WC (FORWARD JOU	00053653 - UMZINTO TO SHAYAMOYA RNEY)		
	DEPART FROM	THE UMZINTO TAXI RANK, TURN LEFT D ROAD, OFF LOAD AT THE TOWNSHIP	AT THE UMZINTO MAIN ROAD, TURN LEFT INTO TO P AND RETURN.	OWN BOARD, PROCEED TO SHAYAMOYA
	(RETURN JOURI	IEY)		
	DEPART FROM S LOAD AT KWIK F LOAD PASSENG	TIT, OFF LOAD AT KISMET, OFF LOAD A	PASSENGERS, TURN LEFT TO TOWN BOARD, OFF AT ADAMS STORE, PROCEED TO UMZINTO AND OF	LOAD PASSENGERS, TURN RIGHT AND OFF FF LOAD AT UMZINTO TAXI RANK AND OFF

Ż		transport Department: Transport		GAZETTE LGKZNG35-2023-NOV	
-		Province of KwaZulu-Natal		REGION: ALL	
)	Application Nur	nber: APP0165218	2)	Gazette Number: LGKZNG35-2023-NOV	
)	Applicant: SC D ID NO. 78072154 Association: VL		4)	Applicant Address: P.O.BOX 169 UMKOMAAS KWAZULU-NATAL	
)	Existing Licenc ID NO. NOT APF	e Holder: NOT APPLICABLE °LICABLE	6)	4170 Existing Licence Holder Address: NOT APPLICABLE	
)	Type of applicat	tion: NEW OPERATING LICENCE	8)	Operating Licence Number: LGKZN1003000433	
)	Vehicle Type: M	IINIBUS	10)	1 X 15 (SEATED) + 0 (STANDING)	
1)	Region: UGU-O	GWINI			
2.1	22067422066V10	0055288 - TSHEKOMBE TO UMZINTO			
	UNMARKED RO RANK THEN DR PF P197/3 AND I	ADS SUCH AS D1109, D1068, D1069, ETC, PRO IVE ALONG ROAD NUMBER P77/0 AND JOIN R P188 THEN SET DOWN PASSENGERS OF DER TO ROAD NUMBER R16 AND DRIVE BACK USIN	CEED ALONG ROAD N OAD NUMBER P197/3 V PARTING TO UMZINTO	NDLAKAPHELI, ETC, THEN TRAVEL ALONG MARKED AND UMBER P77 AND PICK-UP PASSENGERS AT EMSAHWENI T. VHICH LEADS TO AMANDAWE JUCTION TAXII RANK AT THE DRIVE ALONG P197 /3 BECOMING MAIN ROAD IN UMZINT IEN RIGHT INTO THE TAXI RANK IN UMZINTO.	CORNE
	FROM UMZINTC	TAXI RANK TURN RIGHT INTO MAIN ROAD BE	ECOMING ROAD NUMB	ER P197 /3 THEN DRIVE BACKWARDS USING THE SAME FO	RWARI
2.2		0055297 - AMANDAWE TO SCOTTBURGH			
	FROM AMANDAWE JUCTION TAXI RANK PROCEED ALONG R102/ P188 TURN RIGHT INTO R102 SCOTTBURGH DIRECTION THEN LEFT AIRTH STREET THEN PARK IN THE TAXI RANK IN SCOTTBURGH. REVERSE ROUTE: FOR PURPOSE OF SETTING DOWN PASSENGERS WHOSE DESTINATION POINTS IS PARK RYNE, PROCEED ALONG AIRTH STREET TOWARDS SCOTT STREET TRAFFIC CIRCLE THEN DRIVE BACK INTO AIRTH STREET AND DRIVE STRAIGHT THEN TURN LEFT INTO R102 AND FOLLOW THE SAME FOR PURPOSE OF SETTING DOWN PASSENGERS WHOSE DESTINATION WILL LEAD BACK TO THE STARTING POINT IN AMANDAWE JUNCTION. TO PARK RYNE, PROCEED LEFT ALONG R102 AND DRIVE STRAIGHT INTO PARK RYNE, PROCEED LEFT HAND SUEL. AFTER SETTING DOWN				
2.3		JSING THE ROAD R102 TO THE STARTING POI	NT.		
	2206SP2206SH10055299 - AMAHLONGWA TO SCOTTBURGH FORM PICK-UP POINTS IN AMAHLONGWA RURAL AREA ALONG ALL UNMARKED ROADS WHICH LEAD TO THE MAIN ROAD NUMBER P197/ 3, TURN LEFT INTO ROAD NUMBER P188 BECOMING R102 SCOTTBURGH DIRECTION THEN FOLLOW THR ROUTE AS STATED IN ROUTE 12 ABOVE TO BOTH DESTINATION POINTS REVERSE ROUTE: SAME AS THE REVERSE ROUTE IN 12 ABOVE, THEN ALONG ROAD NUMBER P197/ 3 DRIVE BACK TO ALL PICK-UP POINTS USING THE SAME FORWARE ROUTES WHICJ WERE USE IN 12 ABOVE.				
.4	22067422066O0	0055312 - MKHUNYA TO UMZINTO			
		-UP POINTS ALONG ALL MARKED AND UNMAF P188 THEN PROCEED ALONG P197/ 3 UNTIL A		ED ALONG P197/ 3 TURN BACK AT AMANDAWE JUCTION CO ATION POINT.	ORNEF
2.5		TE: RANK IN UMZINTO DRIVE BACKWARDS THEN 20055313 - JONNY TO UMZINTO	PROCEED ALONG TO	ALL THE PICK-UP POINTS.	
			RKED ROADS PROCEE	D ALONG P197/ 3 THEN FOLLOW THE ROUTE TO THE DEST	INATIO
	REVERSE ROUT	TE REVERSE ROUTE THEN PROCEED ALONG TO	ALL THE PICK-UP POI	INTS.	
2.6		10055314 - UMZINTO TO UMKOMAAS			
	TRAVELLING AL	ONG THE SAME ROAD, TURN RIGHT INTO RO	AD NUMBER P78. CON IGHT INTO ROBINSON	DAWE JUNCTION AND PROCEED ONTO AMAHLONGWA ARE TINUE ALONG AND PASS CRAIGIEBURN AND ON ARRIVAL A STREET AND THEN LEFT INTO BISSET STREET AND PARK	AT
				G MACLEAN STREET THEN JOIN ROAD NUMBER P78 AND D	RIVE
.7	2206SW2206LS0	00055277 - DUDUDU TO DURBAN			
	NUMBER P77 BE	TAXI RANK PICK-UP PASSENGERS FROM ALL ECOMING P77/ 0 WHICH BECOMES P197/3 TUF IS STATED IN ROUTE1 ABOVE.	MAIN SUCH AS D1112	2 AND OTHER UNMARKED ROADS, THEN DRIVE ALONG ROANNER P78 THEN LEFT INTO N2 FREEWAY TOWARDS NO	ad Rth ai
		Y: TURN RIGHT INTO P188 THEN LEFT INTO N2 F	REEWAY NORTH AND	PROCEED AS STATED IN ROUTE 1 ABOUVE.	
	REVERSE ROUT				

		transport	GAZETTE
Sh		Department:	LGKZNG35-2023-NOV
- 4		Transport	REGION: ALL
	ADDELINGE SALVIE	Province of KwaZulu-Natal	REGION. ALL
12.8	2206742206SW1	0055290 - VULINDLELA RURAL AREA TO UMK	DMAAS
	D736, ETC THEN EMSAHWENI TA /3 THEN LEFT IN	I PROCEED ALONG CROWDER MAIN ROAD AI XI RANK THEN DRIVE BACKWARDS ALONG T	AREA AND TRAVEL ALONG MARKED AND UNMARKED ROADS SUCH AS D963, D152, ID / OR D1112 TOWARDS DUDUDU PICK-UP PASSENGERS AT TSHENKOMBE AREA AND IE SAME ROADS. FROM CROWDER MAIN ROAD TURN RIGHT INTO ROAD NUMBER P197 GHT THEN RIGHT INTO ROBINSON STREET AND LEFT INTO BISSET STREET THEN PARK T IN UMKOAAS TAXI RANK.
	EITHER TURN R	AS TAXI RANK JOIN PATTERSON STREET BE	COMING MACLEAN STREET AND THEN PROCEED ALONG JOINING ROAD NUMBER P78 EED ALONG ROAD NUMBER P78 AND TURN RIGHT INTO P197/ 3 THEN JOIN CROWDER 2.
12.9	2206SL2206LS10	0055295 - AMANDAWE TO DURBAN	
	FROM AMANDAY STATED ABOVE		02 / P188 TURN LEFT INTO N2 FREEWAY TOWARDS NORTH AND DRIVE ALONG AS
	FREEWAY NORT	WE JUNCTION TAXI RANK PROCEED ALONG F TH AND THEN PROCEED AS STATED IN ROUT f:	
		IT AND JOIN N2 FREEWAY NORTH.	ROAD NUMBER P197/ 3 DRIVE STRAIGHT AND AFTER PASSING SAPPI THEN MAGABHENI
12.10	2206SL2206LS10	0055308 - AMANDAWE TO DURBAN	
			88 BECOMING R102 SCOTTSBURGH DIRECTION TURN LEFT INTO R102 UMKOMAAS O THE DESTINATION POINTS USING THE SAME FORWARD ROUTE IN 1 ABOVE.
	ALTERNATIVEL	<i>(</i> .	
	STATED ABOVE STREET, TURN I	IN ROUTE 1 CARRY ON WITH P78 BECOMING	97/3 TURN RIGHT INTO P78 THEN LEFT INTO N2 FREEWAY NORTH AND DRIVE ALONG AS MACLEAN STREET THEN TURN RIGHT INTO PATTERSON STREET BECOMING HARVEY R102 FROM SCOTTBURGH. AFTER PASSING IIFRACOMBE THEN UMGABABA CONTINUED /E.
	TAKE AN OFF R	AMP AT UMKOMAAS AND JOIN P78 THEN DRIV	.OW THE REVERSE ROUTE AS STATED IN 1 ABOVE THEN ALONG N2 FREEWAY EITHER /E BACKWARDS USING THE SAME FORWARD ROUTE IN REVERSE TO THE STARTING INTO P188 AND DRIVE BACK TO THE STARTING POINT.
12.11	2206SH2209WC	10055319 - SCOTTBURGH TO ISIPINGO	
	UMKOMAAS THE RYNE TURN LEF AMAHLONGWA DIRECTION AS I	EN IFRACOMBE AND CONTINUED ALONG R10 TINTO R102 SCOTTBURGH BECOMING P188 AREA THEN TURN RIGHT INTO P78 AND LEFT N ROUTE 1 ABOVE. ALONG N2 FREEWAY TUF TON ROAD AND LEFT AGAIN INTO OLD MAIN I	REET THEN TURN RIGHT INTO R102 FROM PARK RYNE CONTINUE ALONG PASSING 2 USING THE SAME FORWARD ROUTE IN 1 OR ALTERNATIVELY, ALONG ON R102 PARK DRIVE STRAIGHT AND TURN RIGHT INTO ROAD NUMBER P197/ 3 PASSING INTO N2 FREEWAY NORTH TOWARDS AMANZIMTOTI THEN FOLLOW THE SAME IN LEFT INTO JOYNER ROAD (PROSPECTON WEST) RIGHT INTO WILCOX ROAD M35 LEFT ROAD THEN RIGHT INTO ALEXANDER ROAD THEN PROCEED STRAIGHT TO THE TAXI
	REVERSE ROUT	E.	
			ENUE AND LEFT INTO THOMAS AVENUE THEN RIGHT INTO INWABI ROAD AND TURN LEFT ROAD AND DRIVE BACK TO THE STARTING POINT USING THE SAME FORWARD ROUTE IN

	V @		
		transport	GAZETTE
Q'		Department:	LGKZNG35-2023-NOV
		Transport Province of KwaZulu-Natal	REGION: ALL
	Andrew Strand		
12.12		0055270 - UMKOMAAS TO DURBAN	
	CONTINUE AND		BECOMING HARVEY ROAD TURN LEFT INTO MOODIE STREET THEN ED STRAIGHT ALONG R102 NORTH PASSING IIFRACOMBE, AND EITHER
	ALTERNATIVEL	Υ.	
	RIGHT INTO N2 PASSENGERS A	ON RAMP PROCEED ALONG N2 FREEWAY THEN LEFT INTO T A DESIGNATED AREA DRIVE BACK TO N2 FREEWAY NOF FT AGAIN INTO ADAMS ROAD IN AMANZIMTOTI. TURN RIGH	IUE ALONG R102. TURN LEFT INTO R603 (KINGSWAY/WINKLESPRUIT) AND SEADOONE ROAD DOONSIDE OFF RAMP AFTER SETTING DOWN THWADS. TURN LEFT INTO ADAMS ROAD OFF RAMP AND LEFT INTO LEWIS T INTO KINGSWAY R102 AND LEFT INTO ADAMS ROAD AND THEN DRIVE
	ALTERNATIVEL	<i>′</i> ,	
	HEATHER ROAD	AND LEFT AGAIN INTO DICKENS ROAD THEN RIGHT INTO RRIVAL AT PROSPECTON TURN LEFT INTO JOYNER ROAD /35 AND THEN TURN RIGHT INTO PROSPECTON ROAD THE	THEN PROCEED ALONG R102 PASSING KINGSWAY HISPITAL. LEFT INTO N2 FREEWAY NORTHWARDS AND CONTINUED DRIVING ALONG THE BECOMING JEFFELS ROAD AND PROCEED ALONG THEN TURN RIGHT INTO IN LEFT INTO N2 FREEWAY NORTHWARDS AND PROCEED ALONG
	ALTERNATIVEL	Υ.	
	TURN LEFT INTO JOIN R102 SOUT) PROSPECTON ROAD AND RIGHT INTO OLD MAIN ROAD A H COAST ROAD TOWARDS MEREBANK THEN DURBAN.	ND RIGHT INTO PRINCE MCWAYIZENI DRIVE. TURN RIGHT INTO M30 THEN
	ALTERNATEVE	Y,	
	JOIN M4 INKOSI	ALBERT LUTHULI AND CONTINUE DRIVING ALONG M4, OR	THEN THEN LEFT INTO R102 TOWARDS DURBAN. PROCEED ALONG AND TURN LEFT INTO AN OFF RAMP NEAR CLAIRWOOD HORSE RACE COURSE DUTH COAST ROAD THEN CARRY ON ALONG R102 SOUTH COAST ROAD.
	ALTERNATIVEL	<i>′</i> ,	
			14 INKOSI ALBERT OR PRECEED ALONG QUALITY STREET THEN TURN LEFT IAMP AND DRIVE ALONG TOWARDS DURBAN. ALONG SOUTH COAST ROAD
	(A) TURN LEFT I	NTO M7 / EDWIN SWALES DRIVE THEN RIGHT INTO R102 U JRN RIGHT INTO BEREA AND JOIN WEST STREET	MBILO DIRECTION AND PROCEED ALONG R102N BECOMING UMBILO ROAD
	(B) PROCEED A	ND JOIN WISLEY ROAD TOWARDS MAYDON WARF THEN J 7 RIGHT ON M5 TOWARDS UMBILO DIRECTION AGAIN INTO	DIN MYDON ROAD AND TURN LEFT INTO M11 / MOORE ROAD. UMBILO ROAD BECOMING THEN DRIVE FORWARD AS STATED IN
12.13	2206SW2209WC	00055311 - UMKOMAAS TO UMGABABA.	
		RANK IN UMKOMAAS DRIVE ALONG PATTERSON STREET 2 FROM SCOTTBURGH, CONTINUED ALONG PASSING IIFR	BECOMING HARVEY STREET THEN TURN LEFT INTO MOODIE STREET AND ACOMBE THEN ARRIVE AT UMGABABA.
	REVERSE ROUT	E: NK IN UMGABABA JOIN R102 THEN DRIVE ALONG BACK T() THE STARTING POINT
12.14			THE KZN ONLY. NO PICKING UP OR SETTING DOWN OF PASSENGERS EN
12.15	2206742206LS10	055286 - JONNY RURAL TO DURBAN	
	FROM PICK-UP P77 AND DRIVE	POINTS IN MARKED AND UNMARKED ROADS SUCH AS D97 ALONG AS STATED IN ROUTE 2 ABOVE TO THE DESTINATI	1, D972, TWO STICKS ROAD, ETC. AND PROCEED ALONG ROAD NUMBER ON POINTS.
			N THE REVERSE ROUTE 2 ABOVE THEN FOLLOW THE DIRECTION AS GIVEN
12.16	22067421004R10	055280 - MKHUNYA TO DURBAN	
	FROM PICK-UP SUCH AS D965, POINT.	POINTS IN SETTLEMENTS SUCH AS VISHAVISHA, MOSHAN D970, D1101, ETC PROCEED ALONG INTO RAD NUMBER P7	A, CHIBINI TAXI RANK ETC., DRIVE ALONG MARKED AND UNMARKED ROADS 7 THEN DRIVE ALONG AS STATED IN ROUTE 2 ABOVE TO THE DESTINATION
			HE REVERSE ROUTE2 ABOVE THEN PROCEED BACK TO THE DIFFERENT

		transport Department: Transport Province of KwaZulu-Natal		GAZETTE LGKZNG35-2023-NOV REGION: ALL
1)	Application Nun	nber: APP0162264	2)	Gazette Number: LGKZNG35-2023-NOV
3)	Applicant: L VAI ID NO. 85090552 Association: DC		4)	Applicant Address: P.O. BOX147 KEARSNEY 4453
5)	Existing Licence ID NO. NOT APP	∋ Holder: NOT APPLICABLE 'LICABLE	6)	Existing Licence Holder Address: NOT APPLICABLE
7)	Type of applicat	ion: NEW OPERATING LICENCE	8)	Operating Licence Number: NOTAVAILABLE
9)	Vehicle Type: M	INIBUS	10)	1 X 15 (SEATED) + 0 (STANDING)
11)	Region: ILEMBE			
12.1	BALLITO VIA SH FROM BALLITO I UMHLALI,SHAKA	1047557 - SHAKASKRAAL - TONGAAT AKASKRAAL TO TONGAAT BUSINESS PARK TAXI RANK (PICK UP PASSENGERS) HIEAD,COMPENSATION AND FRASERS AND DROPPIN SERS,SHAKASHEAD,COMPENSATION ,UMHLALI, SHAF	NG OFF IN TOW	N CENTRE AT TONGAAT TAXI RANK AND RETURN ALONG SAME
12.2	FROM BALLITO I OCEAN DRIVE, S TOWNSHIP, GLE	SHEFFIELD DRIVE, MR474, N2 TO SHAKA'S HEAD, R102,	UMHLALI VILLA	LIITO DRIVE, COMPENSATION BEACH ROAD, DOLPHIN CRESCENT, GE,R102 TO SHAKA KRAAL, NKOBONGO 2 TO STANGER TOWN CENTRE AND RETURN ALONG SAME ROUTE
12.3	FROM BALLITO I BALLITO DRIVE,			AN DRIVE, DOLPHIN CRESCENT, COMPENSATION BEACH ROAD, I HIGHWAY TO TONGAAT TOWN CENTRE FOR DROP OFF AND
12.4	FROM BALLITO	1047561 - BALLITO TO DURBAN BUSINESS PARK TAXI RANK,PICK UP,ALONG M4 SOU D BALLITO BUSINESS PARK.	TH,ZIMBALI (PIC	CK UP) TO DURBAN CITY CENTRE PICK UP AND RETURN ALONG
12.5			AWA ROAD,R34	4, TO "A" TAXI RANK DROPPING OFF ONLY AND RETURN EMPTY TO
12.6	2206LS2206LS00	047564 - BALLITO TO DRIEFONTEIN		
		BUSINESS PARK TAXI RANK, PICK UP,SHAKASKRAAL) BALLITO BUSINESS PARK TAXI RANK.	TAXI RANK TO	DRIEFONTEIN (DROP OFF AND PICK UP) AND RETURN ALONG
12.7	FROM BALLITO I	1047565 - BALLITO TO GLENDALE BUSINESS PARK,PICKING UP AND DROPPING OFF AL SAME ROUTE TO BALLITO BUSINESS PARK PICKING		ASHEAD, UMHLALI, BHIDAKHONA PRIMARY, GLENDALE SAPS AND IG OFF ALONG THE ROAD.

		transport Department: Transport Province of KwaZulu-Natal		GAZETTE LGKZNG35-2023-NOV REGION: ALL
1)	Application Nun	nber: APP0162263	2)	Gazette Number: LGKZNG35-2023-NOV
3)	Applicant: P MS ID NO. 83010958 Association: DC		4)	Applicant Address: P.O BOX 27 SHAKASKRAAL 4430
5)	Existing Licence ID NO. NOT APP	e Holder: NOT APPLICABLE PLICABLE	6)	Existing Licence Holder Address: NOT APPLICABLE
7)	Type of applicat	ion: NEW OPERATING LICENCE	8)	Operating Licence Number: NOTAVAILABLE
9)	Vehicle Type: M	INIBUS	10)	1 X 15 (SEATED) + 0 (STANDING)
11)	Region: ILEMBE			
12.1	BALLITO VIA SHA FROM BALLITO I UMHLALI,SHAKA)047557 - SHAKASKRAAL - TONGAAT AKASKRAAL TO TONGAAT BUSINESS PARK TAXI RANK (PICK UP PASSENGERS) JO HEAD,COMPENSATION AND FRASERS AND DROPPING SERS,SHAKASHEAD,COMPENSATION ,UMHLALI, SHAKAS	OFF IN TOW	N CENTRE AT TONGAAT TAXI RANK AND RETURN ALONG SAME
12.2	FROM BALLITO I OCEAN DRIVE, S TOWNSHIP, GLE	SHEFFIELD DRIVE, MR474, N2 TO SHAKA'S HEAD, R102, UN	IHLALI VILLA	LIITO DRIVE, COMPENSATION BEACH ROAD, DOLPHIN CRESCENT, GE,R102 TO SHAKA KRAAL, NKOBONGO 2 TO STANGER TOWN CENTRE AND RETURN ALONG SAME ROUTE
12.3	FROM BALLITO I BALLITO DRIVE,			AN DRIVE, DOLPHIN CRESCENT, COMPENSATION BEACH ROAD, N HIGHWAY TO TONGAAT TOWN CENTRE FOR DROP OFF AND
12.4	FROM BALLITO)047561 - BALLITO TO DURBAN BUSINESS PARK TAXI RANK,PICK UP,ALONG M4 SOUTH, D BALLITO BUSINESS PARK.	ZIMBALI (PI	CK UP) TO DURBAN CITY CENTRE PICK UP AND RETURN ALONG
12.5			VA ROAD,R3	4, TO "A" TAXI RANK DROPPING OFF ONLY AND RETURN EMPTY TO
12.6	2206LS2206LS00	0047564 - BALLITO TO DRIEFONTEIN		
		BUSINESS PARK TAXI RANK, PICK UP,SHAKASKRAAL TA) BALLITO BUSINESS PARK TAXI RANK.	XI RANK TO	DRIEFONTEIN (DROP OFF AND PICK UP) AND RETURN ALONG
12.7	FROM BALLITO	0047565 - BALLITO TO GLENDALE BUSINESS PARK,PICKING UP AND DROPPING OFF ALON SAME ROUTE TO BALLITO BUSINESS PARK PICKING UP		ASHEAD, UMHLALI, BHIDAKHONA PRIMARY, GLENDALE SAPS AND NG OFF ALONG THE ROAD.

		transport Department: Transport Province of KwaZulu-Natal		GAZETTE LGKZNG35-2023-NOV REGION: ALL
1)	Application Nur	nber: APP0162262	2)	Gazette Number: LGKZNG35-2023-NOV
3)	Applicant: BI NO ID NO. 63112855 Association: DO		4)	Applicant Address: LO 587 MELLOWOOD PARK SHAKASKRAAL 4450
5)	Existing Licenc ID NO. NOT APP	e Holder: NOT APPLICABLE PLICABLE	6)	Existing Licence Holder Address: NOT APPLICABLE
7)	Type of applicat	tion: NEW OPERATING LICENCE	8)	Operating Licence Number: NOTAVAILABLE
9)	Vehicle Type: M	IINIBUS	10)	1 X 13 (SEATED) + 0 (STANDING)
11)	Region: ILEMBE	<u>-</u>		
12.1	BALLITO VIA SH FROM BALLITO UMHLALI,SHAKA	0047557 - SHAKASKRAAL - TONGAAT IAKASKRAAL TO TONGAAT BUSINESS PARK TAXI RANK (PICK UP PASSENGERS) JOI AHEAD,COMPENSATION AND FRASERS AND DROPPING G SERS,SHAKASHEAD,COMPENSATION ,UMHLALI, SHAKAS	OFF IN TOW	N CENTRE AT TONGAAT TAXI RANK AND RETURN ALONG SAME
12.2	FROM BALLITO OCEAN DRIVE, TOWNSHIP,GLE	SHEFFIELD DRIVE, MR474, N2 TO SHAKA'S HEAD, R102, UM	IHLALI VILLA	LIITO DRIVE, COMPENSATION BEACH ROAD, DOLPHIN CRESCENT, IGE,R102 TO SHAKA KRAAL, NKOBONGO 2 TO STANGER TOWN CENTRE AND RETURN ALONG SAME ROUTE
12.3	FROM BALLITO BALLITO DRIVE			AN DRIVE, DOLPHIN CRESCENT, COMPENSATION BEACH ROAD, N HIGHWAY TO TONGAAT TOWN CENTRE FOR DROP OFF AND
12.4	FROM BALLITO	0047561 - BALLITO TO DURBAN BUSINESS PARK TAXI RANK,PICK UP,ALONG M4 SOUTH, O BALLITO BUSINESS PARK.	ZIMBALI (PI	CK UP) TO DURBAN CITY CENTRE PICK UP AND RETURN ALONG
12.5			/A ROAD,R3	4, TO "A" TAXI RANK DROPPING OFF ONLY AND RETURN EMPTY TO
12.6	2206LS2206LS0	0047564 - BALLITO TO DRIEFONTEIN		
		BUSINESS PARK TAXI RANK, PICK UP,SHAKASKRAAL TA: O BALLITO BUSINESS PARK TAXI RANK.	XI RANK TO	DRIEFONTEIN (DROP OFF AND PICK UP) AND RETURN ALONG
12.7	FROM BALLITO	0047565 - BALLITO TO GLENDALE BUSINESS PARK, PICKING UP AND DROPPING OFF ALON S SAME ROUTE TO BALLITO BUSINESS PARK PICKING UP		ASHEAD, UMHLALI, BHIDAKHONA PRIMARY, GLENDALE SAPS AND NG OFF ALONG THE ROAD.

		transport Department: Transport Province of KwaZulu-Natal		GAZETTE LGKZNG35-2023-NOV REGION: ALL
1)	Application Nun	nber: APP0162261	2)	Gazette Number: LGKZNG35-2023-NOV
3)	Applicant: MVS ID NO. 77040656 Association: DC		4)	Applicant Address: 39 KINGSTON ESTATE SIMBITHI 4420
5)	Existing Licence ID NO. NOT APP	e Holder: NOT APPLICABLE [•] LICABLE	6)	Existing Licence Holder Address: NOT APPLICABLE
7)	Type of applicat	ion: NEW OPERATING LICENCE	8)	Operating Licence Number: NOTAVAILABLE
9)	Vehicle Type: M	INIBUS	10)	1 X 15 (SEATED) + 0 (STANDING)
11)	Region: ILEMBE			
12.1	BALLITO VIA SHA FROM BALLITO I UMHLALI,SHAKA)047557 - SHAKASKRAAL - TONGAAT AKASKRAAL TO TONGAAT BUSINESS PARK TAXI RANK (PICK UP PASSENGERS) JO HEAD,COMPENSATION AND FRASERS AND DROPPING SERS,SHAKASHEAD,COMPENSATION ,UMHLALI, SHAKAS	OFF IN TOW	N CENTRE AT TONGAAT TAXI RANK AND RETURN ALONG SAME
12.2	FROM BALLITO I OCEAN DRIVE, S TOWNSHIP, GLE	SHEFFIELD DRIVE, MR474, N2 TO SHAKA'S HEAD, R102, UN	/HLALI VILLA	LIITO DRIVE, COMPENSATION BEACH ROAD, DOLPHIN CRESCENT, GE,R102 TO SHAKA KRAAL, NKOBONGO 2 TO STANGER TOWN CENTRE AND RETURN ALONG SAME ROUTE
12.3	FROM BALLITO I BALLITO DRIVE,			AN DRIVE, DOLPHIN CRESCENT, COMPENSATION BEACH ROAD, N HIGHWAY TO TONGAAT TOWN CENTRE FOR DROP OFF AND
12.4	FROM BALLITO I)047561 - BALLITO TO DURBAN BUSINESS PARK TAXI RANK,PICK UP,ALONG M4 SOUTH D BALLITO BUSINESS PARK.	,ZIMBALI (PI	CK UP) TO DURBAN CITY CENTRE PICK UP AND RETURN ALONG
12.5			VA ROAD,R3	4, TO "A" TAXI RANK DROPPING OFF ONLY AND RETURN EMPTY TO
12.6	2206LS2206LS00	0047564 - BALLITO TO DRIEFONTEIN		
		BUSINESS PARK TAXI RANK, PICK UP,SHAKASKRAAL TA O BALLITO BUSINESS PARK TAXI RANK.	XI RANK TO	DRIEFONTEIN (DROP OFF AND PICK UP) AND RETURN ALONG
12.7	FROM BALLITO I)047565 - BALLITO TO GLENDALE BUSINESS PARK,PICKING UP AND DROPPING OFF ALON S SAME ROUTE TO BALLITO BUSINESS PARK PICKING UI		ASHEAD, UMHLALI, BHIDAKHONA PRIMARY, GLENDALE SAPS AND NG OFF ALONG THE ROAD.

		transport Department: Transport Province of KwaZulu-Natal		GAZETTE LGKZNG35-2023-NOV REGION: ALL
1)	Application Nun	nber: APP0162259	2)	Gazette Number: LGKZNG35-2023-NOV
3)	Applicant: N LE ID NO. 73093053 Association: DC		4)	Applicant Address: PO BOX 145 SHAKASKRAAL, 4430
5)	Existing Licence ID NO. NOT APF	e Holder: NOT APPLICABLE 'LICABLE	6)	Existing Licence Holder Address: NOT APPLICABLE
7)	Type of applicat	ion: NEW OPERATING LICENCE	8)	Operating Licence Number: NOTAVAILABLE
9)	Vehicle Type: M	INIBUS	10)	1 X 15 (SEATED) + 0 (STANDING)
11)	Region: ILEMBE			
12.1	BALLITO VIA SH FROM BALLITO UMHLALI,SHAKA)047557 - SHAKASKRAAL - TONGAAT AKASKRAAL TO TONGAAT BUSINESS PARK TAXI RANK (PICK UP PASSENGERS) J HEAD, COMPENSATION AND FRASERS AND DROPPIN SERS, SHAKASHEAD, COMPENSATION, UMHLALI, SHAK.	G OFF IN TOW	N CENTRE AT TONGAAT TAXI RANK AND RETURN ALONG SAME
12.2	FROM BALLITO OCEAN DRIVE, S TOWNSHIP, GLE	SHEFFIELD DRIVE, MR474, N2 TO SHAKA'S HEAD, R102, L	JMHLALI VILLA	LIITO DRIVE, COMPENSATION BEACH ROAD, DOLPHIN CRESCENT, GE,R102 TO SHAKA KRAAL, NKOBONGO 2 TO STANGER TOWN CENTRE AND RETURN ALONG SAME ROUTE
12.3	FROM BALLITO BALLITO DRIVE,)047558 - BALLITO TO TONGAAT BUSINESS PARK, NORTH ALONG N2,MR474,SHEFFIELI M4 SOUTH, ZIMBALI(PICK AND DROP) AND FINALLY AL THE SAME ROUTE.	D DRIVE, OCE ONG WATSON	AN DRIVE, DOLPHIN CRESCENT, COMPENSATION BEACH ROAD, N HIGHWAY TO TONGAAT TOWN CENTRE FOR DROP OFF AND
12.4	FROM BALLITO)047561 - BALLITO TO DURBAN BUSINESS PARK TAXI RANK,PICK UP,ALONG M4 SOUT D BALLITO BUSINESS PARK.	H,ZIMBALI (PI	CK UP) TO DURBAN CITY CENTRE PICK UP AND RETURN ALONG
12.5			WA ROAD,R3	4, TO "A" TAXI RANK DROPPING OFF ONLY AND RETURN EMPTY TO
12.6	2206LS2206LS00	0047564 - BALLITO TO DRIEFONTEIN		
		BUSINESS PARK TAXI RANK, PICK UP,SHAKASKRAAL 1 D BALLITO BUSINESS PARK TAXI RANK.	TAXI RANK TO	DRIEFONTEIN (DROP OFF AND PICK UP) AND RETURN ALONG
12.7	FROM BALLITO	0047565 - BALLITO TO GLENDALE BUSINESS PARK,PICKING UP AND DROPPING OFF ALC SAME ROUTE TO BALLITO BUSINESS PARK PICKING		ASHEAD, UMHLALI, BHIDAKHONA PRIMARY, GLENDALE SAPS AND NG OFF ALONG THE ROAD.

		transport Department: Transport Province of KwaZulu-Natal		GAZETTE LGKZNG35-2023-NOV REGION: ALL
1)	Application Nun	nber: APP0162258	2)	Gazette Number: LGKZNG35-2023-NOV
3)	Applicant: J GO ID NO. 84112352 Association: DC		4)	Applicant Address: PO BOX 57 SHAKASKRAAL 4430
5)	Existing Licence ID NO. NOT APP	e Holder: NOT APPLICABLE ² LICABLE	6)	Existing Licence Holder Address: NOT APPLICABLE
7)	Type of applicat	ion: NEW OPERATING LICENCE	8)	Operating Licence Number: NOTAVAILABLE
9)	Vehicle Type: M	INIBUS	10)	1 X 15 (SEATED) + 0 (STANDING)
11)	Region: ILEMBE			
12.1	BALLITO VIA SHA FROM BALLITO I UMHLALI,SHAKA)047557 - SHAKASKRAAL - TONGAAT AKASKRAAL TO TONGAAT BUSINESS PARK TAXI RANK (PICK UP PASSENGERS) JC HEAD, COMPENSATION AND FRASERS AND DROPPING SERS, SHAKASHEAD, COMPENSATION , UMHLALI, SHAKAS	OFF IN TOW	N CENTRE AT TONGAAT TAXI RANK AND RETURN ALONG SAME
12.2	FROM BALLITO I OCEAN DRIVE, S TOWNSHIP, GLE	SHEFFIELD DRIVE, MR474, N2 TO SHAKA'S HEAD, R102, UN	AHLALI VILLA	LIITO DRIVE, COMPENSATION BEACH ROAD, DOLPHIN CRESCENT, GE,R102 TO SHAKA KRAAL, NKOBONGO 2 TO STANGER TOWN CENTRE AND RETURN ALONG SAME ROUTE
12.3	FROM BALLITO I BALLITO DRIVE,			AN DRIVE, DOLPHIN CRESCENT, COMPENSATION BEACH ROAD, N HIGHWAY TO TONGAAT TOWN CENTRE FOR DROP OFF AND
12.4	FROM BALLITO)047561 - BALLITO TO DURBAN BUSINESS PARK TAXI RANK,PICK UP,ALONG M4 SOUTH D BALLITO BUSINESS PARK.	,ZIMBALI (PI	CK UP) TO DURBAN CITY CENTRE PICK UP AND RETURN ALONG
12.5			VA ROAD,R3	4, TO "A" TAXI RANK DROPPING OFF ONLY AND RETURN EMPTY TO
12.6	2206LS2206LS00	0047564 - BALLITO TO DRIEFONTEIN		
		BUSINESS PARK TAXI RANK, PICK UP,SHAKASKRAAL TA O BALLITO BUSINESS PARK TAXI RANK.	XI RANK TO	DRIEFONTEIN (DROP OFF AND PICK UP) AND RETURN ALONG
12.7	FROM BALLITO)047565 - BALLITO TO GLENDALE BUSINESS PARK,PICKING UP AND DROPPING OFF ALON SAME ROUTE TO BALLITO BUSINESS PARK PICKING U		ASHEAD, UMHLALI, BHIDAKHONA PRIMARY, GLENDALE SAPS AND NG OFF ALONG THE ROAD.

		transport Department: Transport Province of KwaZulu-Natal		GAZETTE LGKZNG35-2023-NOV REGION: ALL
1)	Application Nun	nber: APP0162257	2)	Gazette Number: LGKZNG35-2023-NOV
3)	Applicant: J GO ID NO. 84112352 Association: DC		4)	Applicant Address: PO BOX 57 SHAKASKRAAL 4430
5)	Existing Licence ID NO. NOT APF	e Holder: NOT APPLICABLE PLICABLE	6)	Existing Licence Holder Address: NOT APPLICABLE
7)	Type of applicat	tion: NEW OPERATING LICENCE	8)	Operating Licence Number: NOTAVAILABLE
9)	Vehicle Type: M	INIBUS	10)	1 X 15 (SEATED) + 0 (STANDING)
11)	Region: ILEMBE			
12.1	BALLITO VIA SH FROM BALLITO UMHLALI,SHAKA	0047557 - SHAKASKRAAL - TONGAAT AKASKRAAL TO TONGAAT BUSINESS PARK TAXI RANK (PICK UP PASSENGERS) . HIEAD,COMPENSATION AND FRASERS AND DROPPIN SERS,SHAKASHEAD,COMPENSATION ,UMHLALI, SHAK	G OFF IN TOW	N CENTRE AT TONGAAT TAXI RANK AND RETURN ALONG SAME
12.2	FROM BALLITO OCEAN DRIVE, S TOWNSHIP, GLE	SHEFFIELD DRIVE, MR474, N2 TO SHAKA'S HEAD, R102, U	JMHLALI VILLA	LIITO DRIVE, COMPENSATION BEACH ROAD, DOLPHIN CRESCENT, GE,R102 TO SHAKA KRAAL, NKOBONGO 2 TO STANGER TOWN CENTRE AND RETURN ALONG SAME ROUTE
12.3	FROM BALLITO BALLITO DRIVE,			AN DRIVE, DOLPHIN CRESCENT, COMPENSATION BEACH ROAD, HIGHWAY TO TONGAAT TOWN CENTRE FOR DROP OFF AND
12.4	FROM BALLITO)047561 - BALLITO TO DURBAN BUSINESS PARK TAXI RANK,PICK UP,ALONG M4 SOUT O BALLITO BUSINESS PARK.	H,ZIMBALI (PIC	CK UP) TO DURBAN CITY CENTRE PICK UP AND RETURN ALONG
12.5			AWA ROAD,R34	4, TO "A" TAXI RANK DROPPING OFF ONLY AND RETURN EMPTY TO
12.6	2206LS2206LS00	0047564 - BALLITO TO DRIEFONTEIN		
		BUSINESS PARK TAXI RANK, PICK UP,SHAKASKRAAL ⁻ O BALLITO BUSINESS PARK TAXI RANK.	TAXI RANK TO	DRIEFONTEIN (DROP OFF AND PICK UP) AND RETURN ALONG
12.7	FROM BALLITO	0047565 - BALLITO TO GLENDALE BUSINESS PARK,PICKING UP AND DROPPING OFF ALC 3 SAME ROUTE TO BALLITO BUSINESS PARK PICKING		ASHEAD, UMHLALI, BHIDAKHONA PRIMARY, GLENDALE SAPS AND IG OFF ALONG THE ROAD.

		transport Department: Transport Province of KwaZulu-Natal		GAZETTE LGKZNG35-2023-NOV REGION: ALL
1)	Application Num	iber: APP0162256	2)	Gazette Number: LGKZNG35-2023-NOV
3)	Applicant: VB M ID NO. 70030955 Association: DC		4)	Applicant Address: 1450 SAN FRANCISCO 189 PRINCE STREET DURBAN 4001
5)	Existing Licence ID NO. NOT APP	Holder: NOT APPLICABLE LICABLE	6)	Existing Licence Holder Address: NOT APPLICABLE
7)	Type of applicat	ion: NEW OPERATING LICENCE	8)	Operating Licence Number: NOTAVAILABLE
9)	Vehicle Type: M	INIBUS	10)	1 X 15 (SEATED) + 0 (STANDING)
11)	Region: ILEMBE			
12.1	.1 2100JU2206LS10047557 - SHAKASKRAAL - TONGAAT BALLITO VIA SHAKASKRAAL TO TONGAAT FROM BALLITO BUSINESS PARK TAXI RANK (PICK UP PASSENGERS) JOIN R102 SHAKASKRAAL (PICKING UP AND DROPPING OFF) UMHLALI,SHAKAHEAD,COMPENSATION AND FRASERS AND DROPPING OFF IN TOWN CENTRE AT TONGAAT TAXI RANK AND RETURN ALONG SAME ROUTE TO FRASERS,SHAKASHEAD,COMPENSATION, UMHLALI, SHAKASKRAAL AND FINALLY TO BALLITO BUSINESS PARK TAXI RANK.			
12.2	FROM BALLITO E OCEAN DRIVE, S TOWNSHIP, GLEI	HEFFIELD DRIVE, MR474, N2 TO SHAKA'S HEAD, R102, UMH	ILALI VILLA	ALIITO DRIVE, COMPENSATION BEACH ROAD, DOLPHIN CRESCENT, AGE,R102 TO SHAKA KRAAL, NKOBONGO 2 TO STANGER TOWN CENTRE AND RETURN ALONG SAME ROUTE
12.3	FROM BALLITO E BALLITO DRIVE,	047558 - BALLITO TO TONGAAT JUSINESS PARK, NORTH ALONG N2,MR474,SHEFFIELD DF V4 SOUTH, JUMBALI(PICK AND DROP) AND FINALLY ALON THE SAME ROUTE.	RIVE, OCE G WATSOI	AN DRIVE, DOLPHIN CRESCENT, COMPENSATION BEACH ROAD, N HIGHWAY TO TONGAAT TOWN CENTRE FOR DROP OFF AND
12.4	FROM BALLITO E	047561 - BALLITO TO DURBAN BUSINESS PARK TAXI RANK,PICK UP,ALONG M4 SOUTH,Z) BALLITO BUSINESS PARK.	imbali (Pi	CK UP) TO DURBAN CITY CENTRE PICK UP AND RETURN ALONG
12.5	2206LS2206LS00047563 - BALLITO TO EMPANGENI FROM BALLITO BUSINESS PARK TAXI RANK, M4 NORTH,DIRECT TO TAWA ROAD,R34, TO "A" TAXI RANK DROPPING OFF ONLY AND RETURN EMPTY TO BALLITO BUSINESS PARK.			4, TO "A" TAXI RANK DROPPING OFF ONLY AND RETURN EMPTY TO
12.6	2206LS2206LS00	047564 - BALLITO TO DRIEFONTEIN		
		BUSINESS PARK TAXI RANK, PICK UP,SHAKASKRAAL TAX) BALLITO BUSINESS PARK TAXI RANK.	I RANK TO	DRIEFONTEIN (DROP OFF AND PICK UP) AND RETURN ALONG
12.7	FROM BALLITO	047565 - BALLITO TO GLENDALE 3USINESS PARK,PICKING UP AND DROPPING OFF ALONG SAME ROUTE TO BALLITO BUSINESS PARK PICKING UP		ASHEAD, UMHLALI, BHIDAKHONA PRIMARY, GLENDALE SAPS AND NG OFF ALONG THE ROAD.

		transport Department: Transport Province of KwaZulu-Natal		GAZETTE LGKZNG35-2023-NOV REGION: ALL
1)	Application Nun	nber: APP0162254	2)	Gazette Number: LGKZNG35-2023-NOV
3)	Applicant: VB M ID NO. 70030955 Association: DC		4)	Applicant Address: 1450 SAN FRANCISCO 189 PRINCE STREET DURBAN 4001
5)	Existing Licence ID NO. NOT APP	B Holder: NOT APPLICABLE LICABLE	6)	Existing Licence Holder Address: NOT APPLICABLE
7)	Type of applicat	ion: NEW OPERATING LICENCE	8)	Operating Licence Number: NOTAVAILABLE
9)	Vehicle Type: M	INIBUS	, 10)	1 X 15 (SEATED) + 0 (STANDING)
11)	Region: ILEMBE			
12.1	BALLITO VIA SHA FROM BALLITO I UMHLALI,SHAKA	1047557 - SHAKASKRAAL - TONGAAT AKASKRAAL TO TONGAAT 3USINESS PARK TAXI RANK (PICK UP PASSENGERS) JOIN HEAD,COMPENSATION AND FRASERS AND DROPPING O SERS,SHAKASHEAD,COMPENSATION ,UMHLALI, SHAKASH	FF IN TOW	IN CENTRE AT TONGAAT TAXI RANK AND RETURN ALONG SAME
12.2	FROM BALLITO I OCEAN DRIVE, S TOWNSHIP, GLEI	SHEFFIELD DRIVE, MR474, N2 TO SHAKA'S HEAD, R102, UMH	ILALI VILLA	ALIITO DRIVE, COMPENSATION BEACH ROAD, DOLPHIN CRESCENT, AGE,R102 TO SHAKA KRAAL, NKOBONGO 2 TO STANGER TOWN CENTRE AND RETURN ALONG SAME ROUTE
12.3	FROM BALLITO I BALLITO DRIVE,			AN DRIVE, DOLPHIN CRESCENT, COMPENSATION BEACH ROAD, N HIGHWAY TO TONGAAT TOWN CENTRE FOR DROP OFF AND
12.4	FROM BALLITO	1047561 - BALLITO TO DURBAN BUSINESS PARK TAXI RANK,PICK UP,ALONG M4 SOUTH,Z D BALLITO BUSINESS PARK.	imbali (Pi	CK UP) TO DURBAN CITY CENTRE PICK UP AND RETURN ALONG
12.5	2206LS2206LS00047563 - BALLITO TO EMPANGENI FROM BALLITO BUSINESS PARK TAXI RANK, M4 NORTH, DIRECT TO TAWA ROAD, R34, TO "A" TAXI RANK DROPPING OFF ONLY AND RETURN EMPTY TO BALLITO BUSINESS PARK.			
12.6	2206LS2206LS00	047564 - BALLITO TO DRIEFONTEIN		
		BUSINESS PARK TAXI RANK, PICK UP,SHAKASKRAAL TAX) BALLITO BUSINESS PARK TAXI RANK.	I RANK TO	DRIEFONTEIN (DROP OFF AND PICK UP) AND RETURN ALONG
12.7	FROM BALLITO	1047565 - BALLITO TO GLENDALE BUSINESS PARK,PICKING UP AND DROPPING OFF ALONG SAME ROUTE TO BALLITO BUSINESS PARK PICKING UP		ASHEAD, UMHLALI, BHIDAKHONA PRIMARY, GLENDALE SAPS AND NG OFF ALONG THE ROAD.

		transport Department: Transport Province of KwaZulu-Natal		GAZETTE LGKZNG35-2023-NOV REGION: ALL
1)	Application Nun	nber: APP0162253	2)	Gazette Number: LGKZNG35-2023-NOV
3)	Applicant: BS M ID NO. 82121158 Association: DC		4)	Applicant Address: PO BOX 15161 STANGER 4450
5)	Existing Licence ID NO. NOT APP	e Holder: NOT APPLICABLE ² LICABLE	6)	Existing Licence Holder Address: NOT APPLICABLE
7)	Type of applicat	ion: NEW OPERATING LICENCE	8)	Operating Licence Number: NOTAVAILABLE
9)	Vehicle Type: M	INIBUS	10)	1 X 15 (SEATED) + 0 (STANDING)
11)	Region: ILEMBE			
12.1	BALLITO VIA SHA FROM BALLITO I UMHLALI,SHAKA)047557 - SHAKASKRAAL - TONGAAT AKASKRAAL TO TONGAAT BUSINESS PARK TAXI RANK (PICK UP PASSENGERS) JO HEAD, COMPENSATION AND FRASERS AND DROPPING SERS, SHAKASHEAD, COMPENSATION, UMHLALI, SHAKAS	OFF IN TOW	N CENTRE AT TONGAAT TAXI RANK AND RETURN ALONG SAME
12.2	FROM BALLITO I OCEAN DRIVE, S TOWNSHIP, GLE	SHEFFIELD DRIVE, MR474, N2 TO SHAKA'S HEAD, R102, UN	IHLALI VILLA	LIITO DRIVE, COMPENSATION BEACH ROAD, DOLPHIN CRESCENT, GE,R102 TO SHAKA KRAAL, NKOBONGO 2 TO STANGER TOWN CENTRE AND RETURN ALONG SAME ROUTE
12.3	FROM BALLITO I BALLITO DRIVE,			AN DRIVE, DOLPHIN CRESCENT, COMPENSATION BEACH ROAD, N HIGHWAY TO TONGAAT TOWN CENTRE FOR DROP OFF AND
12.4	FROM BALLITO)047561 - BALLITO TO DURBAN BUSINESS PARK TAXI RANK,PICK UP,ALONG M4 SOUTH, D BALLITO BUSINESS PARK.	ZIMBALI (PI	CK UP) TO DURBAN CITY CENTRE PICK UP AND RETURN ALONG
12.5			VA ROAD,R3	4, TO "A" TAXI RANK DROPPING OFF ONLY AND RETURN EMPTY TO
12.6	2206LS2206LS00	0047564 - BALLITO TO DRIEFONTEIN		
		BUSINESS PARK TAXI RANK, PICK UP,SHAKASKRAAL TA O BALLITO BUSINESS PARK TAXI RANK.	XI RANK TO	DRIEFONTEIN (DROP OFF AND PICK UP) AND RETURN ALONG
12.7	FROM BALLITO)047565 - BALLITO TO GLENDALE BUSINESS PARK,PICKING UP AND DROPPING OFF ALON SAME ROUTE TO BALLITO BUSINESS PARK PICKING UP		ASHEAD, UMHLALI, BHIDAKHONA PRIMARY, GLENDALE SAPS AND NG OFF ALONG THE ROAD.

		transport Department: Transport Province of KwaZulu-Natal		GAZETTE LGKZNG35-2023-NOV REGION: ALL	
1)	Application Nur	nber: APP0156342	2)	Gazette Number: LGKZNG35-2023-NOV	
3)	Applicant: VP D ID NO. 64062955 Association: MA		4)	Applicant Address: P O BOX 7394 ULUNDI	
				3838	
5)	Existing Licence ID NO. NOT APP	e Holder: NOT APPLICABLE PLICABLE	6)	Existing Licence Holder Address: NOT APPLICABLE	
7)	Type of applicat	tion: ADD AUTHORISATIONS/ROUTES	8)	Operating Licence Number: LGKZN0803000969	
9)	Vehicle Type: M	INIBUS	10)	1 X 15 (SEATED) + 0 (STANDING)	
11)	Region: ZULUL/	AND			
12.1	.1 2206YH22076I10051908 - ULUNDI TO NONGOMA FROM ULUNDI PLAZA TAXI RANK JOIN PRINCESS MAGOGO ROAD AND PROCEED TO KIND DINIZULU HIGHWAY, TURN RIGHT INTO R66 AND PROCEED TO NORGOMA. OFF-LOAD AND LOAD. RETURN TO ULUNDI PLAZA TAXI RANK USING THE SAME ROUTE.				
12.2	FROM ULUNDI F PASSING VOLKE EAST TURNING	RUST AND JOIN N3 NORTH AND TURN LEFT INTO VOSLO	ORUS TAXI	UTH, PROCEED AND JOIN R34 NORTH, JOIN N11 NORTH TO R23 RANK, OFFLOAD AND REJOIN N3 NORTH. JOIN M1 NORTH INTO M2 S STREET AND TURN LEFT INTO WANDERERS STREET, PARK CITY IE SAME ROUTE.	

1		transport		C A ZETTE
2		Department:		GAZETTE
2		Transport		LGKZNG35-2023-NOV
	Althouge Static	Province of KwaZulu-Natal		REGION: ALL
1)	Application Nur	nber: APP0165571	2)	Gazette Number: LGKZNG35-2023-NOV
3)	Applicant: MW I ID NO. 67070759 Association: TH		4)	Applicant Address: P.O. BOX 592 HARDING KWAZULU-NATAL
5)	Existing Licenc ID NO. NOT APF	e Holder: NOT APPLICABLE PLICABLE	6)	4680 Existing Licence Holder Address: NOT APPLICABLE
7)	Type of application	tion: NEW OPERATING LICENCE	8)	Operating Licence Number: LGKZN1003000904
9)	Vehicle Type: M	IINIBUS	10)	1 X 15 (SEATED) + 0 (STANDING)
11)	Region: UGU-O	GWINI		
12.1	FROM APPROVI STREET UNTIL PROCEED ALON ROUTE IN REVE	YOU APPROACH THE LIVINGSTONE / HAWKINS STREET I NG N2 AND TURN LEFT (WEZA ROAD) INTO APPROVED T/ :RSE.	NTERSECT	CHING THE INTERSECTION, TURN LEFT INTO LIVINGSTONE ON; TURN RIGHT INTO HAWKINS STREET LEADING TO N2. SAWMILL. OFFLOAD, LOAD AND RETURN ALONG THE FORWARD
12.2	FROM APPROVI STREET UNTIL	APPROACHING THE LIVINGSTONE / HAWKINS STREET IN	TERSECTIC	CHING THE INTERSECTION, TURN LEFT INTO LIVINGSTONE N; TURN RIGHT INTO HAWKINS STREET LEADING TO N2. E LEFT TO UMZIMKULU ROAD AND PROCEED INTO APPROVED TE IN REVERSE.
12.3	FROM APPROVE	APPROACHING THE LIVINGSTONE / HAWKINS STREET IN TURN RIGHT (EAST), PROCEED INTO APPROVED TAXI R.	TERSECTIC	CHING THE INTERSECTION TURN LEFT INTO LIVINGSTONE IN, TURN RIGHT INTO HAWKINS STREET LEADING TO N2. PROCEED MBOTHO. OFFLOAD, LOAD AND RETURN ALONG THE FORWARD
12.4	FROM APPROVI STREET UNTIL PROCEED ALON	YOU APPROACH THE LIVINGSTONE / HAWKINS STREET I	NTERSECT	CHING THE INTERSECTION, YOU TURN LEFT INTO LIVINGSTONE ON; TURN RIGHT INTO HAWKINS STREET LEADING TO N2. INK IN NYUSWA. OFFLOAD, LOAD AND RETURN ALONG THE
12.5	22026D22026D0 FROM APPROVI STREET UNTIL ALONG N2 AND	0052012 - HARDING TO EKHWEZI ED TAXI RANK IN HARDING TURN LEFT TO FIELD STREET APPROACHING THE LIVINGSTONE / HAWKINS STREET IN	TERSECTIC	CHING THE INTERSECTION, YOU TURN LEFT INTO LIVINGSTONE N; TURN RIGHT INTO HAWKINS STREET LEADING TO N2. PROCEED WEZI (WEZA ROAD). OFFLOAD, LOAD AND RETURN ALONG THE
12.6	FROM APPROVE	APPROACHING LIVINGSTONE / HAWKINS STREET INTERS TURN RIGHT (EAST), PROCEED INTO APPROVED TAXI R.	SECTION, T	CHING THE INTERSECTION, TURN LEFT INTO LIVINGSTONE JRN RIGHT INTO HAWKINS STREET LEADING TO N2. PROCEED TOMBE. OFFLOAD, LOAD AND RETURN ALONG THE FORWARD
12.7		0052019 - HARDING TO KWA-GQIGQA		
	UNTIL APPROAD	CHING THE LIVINGSTONE / HAWKINS STREET INTERSEC	TION, TURN URN TO TH	CHING THE INTERSECTION, LEFT INTO LIVINGSTONE STREET RIGHT INTO HAWKINS STREET LEADING TO N2. AT HAWKINS E LEFT TO KWA-GQIGQA ROAD P327 AND PROCEED INTO TE IN REVERSE.
12.8	22026D22026D0	0052020 - HARDING TO KWAMACHI		
	LEFT INTO LIVIN ROAD UNTIL YO	VGSTONE STREET UNTIL YOU APPROACH THE LIVINGST	ONE / HAW	G THE LIVINGSTONE / FIELD STREET INTERSECTION, YOU TURN SINS STREET YOU TURN TO THE LEFT AND PROCEED WITH BIZANA D APPROVED TAXI RANK. OFFLOAD, LOAD AND RETURN ALONG
12.9	FROM APPROVI			
	PROCEED ALON		G TO THE L	N; AND TURN RIGHT INTO HAWKINS STREET LEADING TO N2. EFT (WEZA ROAD), PROCEED AGAIN INTO APPROVED TAXI RANK N REVERSE.

		transport Department: Transport Province of KwaZulu-Natal		GAZETTE LGKZNG35-2023-NOV REGION: ALL
1)	Application Nur	nber: APP0165656	2)	Gazette Number: LGKZNG35-2023-NOV
3)	Applicant: TN M ID NO. 6802145 Association: VU		4)	Applicant Address: P.O.BOX 30142 UMKOMAAS
5)	Existing Licenc ID NO. NOT APF	e Holder: NOT APPLICABLE PLICABLE	6)	4170 Existing Licence Holder Address: NOT APPLICABLE
7)	Type of applicat	tion: NEW OPERATING LICENCE	8)	Operating Licence Number: LGKZN1003001172
9)	Vehicle Type: M	IINIBUS TAXI	10)	1 X 9-16 (SEATED) + 0 (STANDING)
11)	Region: UGU-O	GWINI		
12.1	FORM PICK-UP LEFT INTO ROA DESTINATION P REVERSE ROUT SAME AS THE R	D NUMBER P188 BECOMING R102 SCOTTBURGH DIRE OINTS 'E:	CTION THEN F	ADS WHICH LEAD TO THE MAIN ROAD NUMBER P197/ 3, TURN OLLOW THR ROUTE AS STATED IN ROUTE 12 ABOVE TO BOTH DRIVE BACK TO ALL PICK-UP POINTS USING THE SAME FORWARD

CONTINUES ON PAGE 130 OF BOOK 2

Printed by and obtainable from the Government Printer, Bosman Street, Private Bag X85, Pretoria, 0001. Contact Centre Tel: 012-748 6200. eMail: info.egazette@gpw.gov.za Publications: Tel: (012) 748 6053, 748 6061, 748 6065



KwaZulu-Natal Province KwaZulu-Natal Provinsie

ISIFUNDAZWE SAKWAZULU-NATALI

Provincial Gazette • Provinsiale Koerant • Igazethi Yesifundazwe

(Registered at the post office as a newspaper) • (As 'n nuusblad by die poskantoor geregistreer) (Irejistiwee njengephephandaba eposihhovisi)


Vol: 18

PIETERMARITZBURG 4 JANUARY 2024

4 JANUARIE 2024

No: 2640

Part 2 of 3



a

Ŷ		transport Department: Transport Province of KwaZulu-Natal		GAZETTE LGKZNG35-2023-NOV REGION: ALL
	Annelis ation New			Gazette Number: LGKZNG35-2023-NOV
))	Applicant: TN M ID NO. 6802145		2) 4) N	Applicant Address: P.O.BOX 30142 UMKOMAAS
)	Existing Licenc ID NO. NOT APF	e Holder: NOT APPLICABLE PLICABLE	6)	4170 Existing Licence Holder Address: NOT APPLICABLE
)	Type of applica	tion: NEW OPERATING LICENCE	8)	Operating Licence Number: LGKZN1003001171
,)	Vehicle Type: M		10)	1 X 9-16 (SEATED) + 0 (STANDING)
1)	Region: UGU-O	GWINI		
2.1	22067422066V10	0055288 - TSHEKOMBE TO UMZINTO		
	UNMARKED RO RANK THEN DR PF P197/3 AND	ADS SUCH AS D1109, D1068, D1069, ETC, PRC IVE ALONG ROAD NUMBER P77/0 AND JOIN R P188 THEN SET DOWN PASSENGERS OF DER TO ROAD NUMBER R16 AND DRIVE BACK USI	DCEED ALONG ROAD N COAD NUMBER P197/3 W RPARTING TO UMZINTO	IDLAKAPHELI, ETC, THEN TRAVEL ALONG MARKED AND UMBER P77 AND PICK-UP PASSENGERS AT EMSAHWENI TAXI VHICH LEADS TO AMANDAWE JUCTION TAXI RANK AT THE CORN . DRIVE ALONG P197 /3 BECOMING MAIN ROAD IN UMZINTO AND IEN RIGHT INTO THE TAXI RANK IN UMZINTO.
	FROM UMZINTC ROUTE.) TAXI RANK TURN RIGHT INTO MAIN ROAD B	ECOMING ROAD NUMB	ER P197 /3 THEN DRIVE BACKWARDS USING THE SAME FORWAR
2.2	2206SL2206SH0	0055297 - AMANDAWE TO SCOTTBURGH		
	FROM AMANDAWE JUCTION TAXI RANK PROCEED ALONG R102/ P188 TURN RIGHT INTO R102 SCOTTBURGH DIRECTION THEN LEFT AIRTH STREET THEN PARK IN THE TAXI RANK IN SCOTTBURGH. REVERSE ROUTE: FOR PURPOSE OF SETTING DOWN PASSENGERS WHOSE DESTINATION POINTS IS PARK RYNE, PROCEED ALONG AIRTH STREET TOWARDS SCOTT STREET TRAFFIC CIRCLE THEN DRIVE BACK INTO AIRTH STREET AND DRIVE STRAIGHT THEN TURN LEFT INTO R102 AND FOLLOW THE SAME FORWARS ROUTE IN REVERSE, AS STATED ABOVE IN 12. THE DIRECTION WILL LEAD BACK TO THE STARTING POINT IN AMANDAWE JUNCTION. TO PARK RYNE, PROCEED LEFT ALONG R102 AND DRIVE STRAIGHT INTO PARK RYNE TAXI RANK ON THE LEFT HAND SIDE. AFTER SETTING DOWN PASSENGERS USING THE ROAD R102 TO THE STARTING POINT.			
2.3	2206SP2206SH1	0055299 - AMAHLONGWA TO SCOTTBURGH		
	LEFT INTO ROA DESTINATION P REVERSE ROU SAME AS THE R	D NUMBER P188 BECOMING R102 SCOTTBUR POINTS TE:	RGH DIRECTION THEN F	ADS WHICH LEAD TO THE MAIN ROAD NUMBER P197/ 3, TURN FOLLOW THR ROUTE AS STATED IN ROUTE 12 ABOVE TO BOTH DRIVE BACK TO ALL PICK-UP POINTS USING THE SAME FORWAR
2.4	22067422066O0	0055312 - MKHUNYA TO UMZINTO		
		UP POINTS ALONG ALL MARKED AND UNMA P188 THEN PROCEED ALONG P197/ 3 UNTIL		ED ALONG P197/ 3 TURN BACK AT AMANDAWE JUCTION CORNEF ATION POINT.
	REVERSE ROUT	TE: I RANK IN UMZINTO DRIVE BACKWARDS THEI	N PROCEED ALONG TO	ALL THE PICK-UP POINTS.
2.5	22067422066O0	0055313 - JONNY TO UMZINTO		
	FROM ALL PICK POINTS.	-UP POINTS ALONG ALL MARKED AND UNMA	RKED ROADS PROCEE	D ALONG P197/ 3 THEN FOLLOW THE ROUTE TO THE DESTINATION
	REVERSE ROUT	TE REVERSE ROUTE THEN PROCEED ALONG TO	O ALL THE PICK-UP POI	NTS.
2.6	22066O2206SW	10055314 - UMZINTO TO UMKOMAAS		
	TRAVELLING AL	ONG THE SAME ROAD, TURN RIGHT INTO RO	DAD NUMBER P78. CON RIGHT INTO ROBINSON	DAWE JUNCTION AND PROCEED ONTO AMAHLONGWA AREA STIL TINUE ALONG AND PASS CRAIGIEBURN AND ON ARRIVAL AT STREET AND THEN LEFT INTO BISSET STREET AND PARK IN THE
				G MACLEAN STREET THEN JOIN ROAD NUMBER P78 AND DRIVE
2.7	2206SW2206LS0	00055277 - DUDUDU TO DURBAN		
	NUMBER P77 B	TAXI RANK PICK-UP PASSENGERS FROM ALI ECOMING P77/ 0 WHICH BECOMES P197/3 TUI IS STATED IN ROUTE1 ABOVE.	L MAIN SUCH AS D1112 RN RIGHT INTO ROAD N	AND OTHER UNMARKED ROADS, THEN DRIVE ALONG ROAD NUMBER P78 THEN LEFT INTO N2 FREEWAY TOWARDS NORTH A
	ALTERNATIVEL ALONG P197/3	Y: TURN RIGHT INTO P188 THEN LEFT INTO N2 F	FREEWAY NORTH AND	PROCEED AS STATED IN ROUTE 1 ABOUVE.
	REVERSE ROUT			

		transport	GAZETTE
4		Department:	LGKZNG35-2023-NOV
		Transport	REGION: ALL
	AUGUNE SAME	Province of KwaZulu-Natal	REGION. ALL
12.8	2206742206SW1	0055290 - VULINDLELA RURAL AREA TO UMKO	/AAS
	D736, ETC THEN EMSAHWENI TA /3 THEN LEFT IN	PROCEED ALONG CROWDER MAIN ROAD ANI XI RANK THEN DRIVE BACKWARDS ALONG THI	IREA AND TRAVEL ALONG MARKED AND UNMARKED ROADS SUCH AS D963, D152, / OR D1112 TOWARDS DUDDUD PICK-UP PASSENGERS AT TSHENKOMBE AREA AND : SAME ROADS. FROM CROWDER MAIN ROAD TURN RIGHT INTO ROAD NUMBER P197 HT THEN RIGHT INTO ROBINSON STREET AND LEFT INTO BISSET STREET THEN PARK IN UMKOAAS TAXI RANK.
	EITHER TURN R	AS TAXI RANK JOIN PATTERSON STREET BEC	DMING MACLEAN STREET AND THEN PROCEED ALONG JOINING ROAD NUMBER P78 ED ALONG ROAD NUMBER P78 AND TURN RIGHT INTO P197/ 3 THEN JOIN CROWDER
12.9	2206SL2206LS10	055295 - AMANDAWE TO DURBAN	
	FROM AMANDAN STATED ABOVE		2 / P188 TURN LEFT INTO N2 FREEWAY TOWARDS NORTH AND DRIVE ALONG AS
	FREEWAY NORT	YE JUNCTION TAXI RANK PROCEED ALONG RO H AND THEN PROCEED AS STATED IN ROUTE	
		WE JUNCTION TAXI RANK PROCEED ALONG RO T AND JOIN N2 FREEWAY NORTH.	AD NUMBER P197/ 3 DRIVE STRAIGHT AND AFTER PASSING SAPPI THEN MAGABHENI
12.10	2206SL2206LS10	055308 - AMANDAWE TO DURBAN	
			B BECOMING R102 SCOTTSBURGH DIRECTION TURN LEFT INTO R102 UMKOMAAS THE DESTINATION POINTS USING THE SAME FORWARD ROUTE IN 1 ABOVE.
	ALTERNATIVELY	<u>.</u>	
	STATED ABOVE	IN ROUTE 1 CARRY ON WITH P78 BECOMING M	7/3 TURN RIGHT INTO P78 THEN LEFT INTO N2 FREEWAY NORTH AND DRIVE ALONG AS IACLEAN STREET THEN TURN RIGHT INTO PATTERSON STREET BECOMING HARVEY 102 FROM SCOTTBURGH. AFTER PASSING IIFRACOMBE THEN UMGABABA CONTINUED 5.
	TAKE AN OFF RA	AMP AT UMKOMAAS AND JOIN P78 THEN DRIVE	W THE REVERSE ROUTE AS STATED IN 1 ABOVE THEN ALONG N2 FREEWAY EITHER BACKWARDS USING THE SAME FORWARD ROUTE IN REVERSE TO THE STARTING ITO P188 AND DRIVE BACK TO THE STARTING POINT.
12.11	2206SH2209WC1	0055319 - SCOTTBURGH TO ISIPINGO	
	UMKOMAAS THE RYNE TURN LEF AMAHLONGWA DIRECTION AS II	EN IIFRACOMBE AND CONTINUED ALONG R102 T INTO R102 SCOTTBURCH BECOMING P188 D AREA THEN TURN RIGHT INTO P78 AND LEFT II N ROUTE 1 ABOVE. ALONG N2 FREEWAY TURN TON ROAD AND LEFT AGAIN INTO OLD MAIN R	EET THEN TURN RIGHT INTO R102 FROM PARK RYNE CONTINUE ALONG PASSING USING THE SAME FORWARD ROUTE IN 1 OR ALTERNATIVELY, ALONG ON R102 PARK RIVE STRAIGHT AND TURN RIGHT INTO ROAD NUMBER P197/3 PASSING ITO N2 FREEWAY NORTH TOWARDS AMANZIMTOTI THEN FOLLOW THE SAME LEFT INTO JOYNER ROAD (PROSPECTON WEST) RIGHT INTO WILCOX ROAD M35 LEFT JAD THEN RIGHT INTO ALEXANDER ROAD THEN PROCEED STRAIGHT TO THE TAXI
	REVERSE ROUT	E.	
			IUE AND LEFT INTO THOMAS AVENUE THEN RIGHT INTO INWABI ROAD AND TURN LEFT DAD AND DRIVE BACK TO THE STARTING POINT USING THE SAME FORWARD ROUTE IN

*	×			
		transport		GAZETTE
- Ch		Department:		LGKZNG35-2023-NOV
		Transport		REGION: ALL
	SUNC.	Province of KwaZulu-Natal		
12.12	2206SW21004R0	00055270 - UMKOMAAS TO DURBAN		
	CONTINUE AND		TERSON STREET BECOMING HARVEY ROAD TU JRGH, AND PROCEED STRAIGHT ALONG R102 N OWARDS NORTH.	
	ALTERNATIVEL	Υ.		
	RIGHT INTO N2 PASSENGERS A	ON RAMP PROCEED ALONG N2 FREEWA T A DESIGNATED AREA DRIVE BACK TO FT AGAIN INTO ADAMS ROAD IN AMANZII	EN ROUTE CONTINUE ALONG R102. TURN LEFT Y THEN LEFT INTO SEADOONE ROAD DOONSID N2 FREEWAY NORTHWADS. TURN LEFT INTO A MTOTI. TURN RIGHT INTO KINGSWAY R102 AND	E OFF RAMP AFTER SETTING DOWN DAMS ROAD OFF RAMP AND LEFT INTO LEWIS
	ALTERNATIVELY	ζ,		
	HEATHER ROAD) AND LEFT AGAIN INTO DICKENS ROAD ARRIVAL AT PROSPECTON TURN LEFT IN M35 AND THEN TURN RIGHT INTO PROSF	2 KINGSWAY AND THEN PROCEED ALONG R102 THEN RIGHT INTO N2 FREEWAY NORTHWARDS ITO JOYNER ROAD BECOMING JEFFELS ROAD A 'ECTON ROAD THEN LEFT INTO N2 FREEWAY N	AND CONTINUED DRIVING ALONG THE AND PROCEED ALONG THEN TURN RIGHT INTO
	ALTERNATIVEL	Υ.		
	TURN LEFT INTO JOIN R102 SOUT	D PROSPECTON ROAD AND RIGHT INTO TH COAST ROAD TOWARDS MEREBANK	OLD MAIN ROAD AND RIGHT INTO PRINCE MCW THEN DURBAN.	AYIZENI DRIVE. TURN RIGHT INTO M30 THEN
	ALTERNATEVEL	LY,		
	JOIN M4 INKOSI	ALBERT LUTHULI AND CONTINUE DRIVIN	INTO RANA ROAD THEN THEN LEFT INTO R102 1 NG ALONG M4, OR TURN LEFT INTO AN OFF RAI IGHT INTO R102 SOUTH COAST ROAD THEN CA	IP NEAR CLAIRWOOD HORSE RACE COURSE
	ALTERNATIVELY	<i>Ι</i> ,		
			TURN LEFT INTO M4 INKOSI ALBERT OR PRECE GHT INTO M4 ON RAMP AND DRIVE ALONG TOW	
	(A) TURN LEFT I	NTO M7 / EDWIN SWALES DRIVE THEN R JRN RIGHT INTO BEREA AND JOIN WEST	IGHT INTO R102 UMBILO DIRECTION AND PROC	EED ALONG R102N BECOMING UMBILO ROAD
	(B) PROCEED A	ND JOIN WISLEY ROAD TOWARDS MAYE 7 RIGHT ON M5 TOWARDS UMBILO DIRE	ON WARF THEN JOIN MYDON ROAD AND TURN CTION AGAIN INTO UMBILO ROAD BECOMING TH	
12.13	2206SW2209WC	00055311 - UMKOMAAS TO UMGABABA.		
	FROM THE TAXI RIGHT INTO R10	RANK IN UMKOMAAS DRIVE ALONG PAT 2 FROM SCOTTBURGH, CONTINUED ALC	TERSON STREET BECOMING HARVEY STREET DNG PASSING IIFRACOMBE THEN ARRIVE AT UN	THEN TURN LEFT INTO MOODIE STREET AND /GABABA.
	REVERSE ROUT		E ALONG BACK TO THE STARTING POINT.	
12.14	2206742206LS10	0055286 - JONNY RURAL TO DURBAN		
	FROM PICK-UP I P77 AND DRIVE	POINTS IN MARKED AND UNMARKED RO ALONG AS STATED IN ROUTE 2 ABOVE 1	ADS SUCH AS D971, D972, TWO STICKS ROAD, E TO THE DESTINATION POINTS.	ETC. AND PROCEED ALONG ROAD NUMBER
			ARDS AS STATED IN THE REVERSE ROUTE 2 AB	OVE THEN FOLLOW THE DIRECTION AS GIVEN
12.15	22067421004R10	0055280 - MKHUNYA TO DURBAN		
			IAVISHA, MOSHANA, CHIBINI TAXI RANK ETC., D D RAD NUMBER P77 THEN DRIVE ALONG AS STA	
	REVERSE ROUT FROM RANK NU PICK-UP POINTS		DS AS STATED IN THE REVERSE ROUTE2 ABOV NTS.	E THEN PROCEED BACK TO THE DIFFERENT

	transport Department: Transport Province of KwaZulu-Natal		GAZETTE LGKZNG35-2023-NOV REGION: ALL
1)	Application Number: APP0166410	2)	Gazette Number: LGKZNG35-2023-NOV
3)	Applicant: FD KHANYASE ID NO. 4910030634089 Association: KWAMAKHUTHA UTD TAXI OWNERS ASSOCIATION	4)	Applicant Address: 1485 STREET KWAMAKHUTHA TOWNSHIP KWA-ZULU NATAL 4126
5)	Existing Licence Holder: NOT APPLICABLE ID NO. NOT APPLICABLE	6)	Existing Licence Holder Address: NOT APPLICABLE
7)	Type of application: NEW OPERATING LICENCE	8)	Operating Licence Number: LKNKZN0121779
9)	Vehicle Type: MINIBUS TAXI	10)	1 X 9-16 (SEATED) + 0 (STANDING)
11)	Region: NINGIZMU 1		
12.1	2206QO2209WC00050300 - KWAMAKHUTHA TO ISIPINGO FROM KWAMAKHUTHA TAXI RANK MTHAMBO ROAD PASSING KWAMAKHU KWAMAKHUTHA COMPREHENSIVE HIGH SCHOOL PASSING SIFISO SUPEF KWAMAKHUTHA SPORTS GROUND PROCEED TO SECTION 19,20,21,22,23 TIOXIDE, EZIMBOKODWENI PASSING KUSAKUSA PRIMARY SCHOOL, ZUZU PRIMARY SCHOOL LEFT INTO OLD MAIN ROAD, LEFT INTO PARDY ROAD / ALONG THE SAME ROUTE IN REVERSE.	RMARKET PASSING JMQHUEL	TO KWAMAKHUTHA COMPREHENSIVE HIGH SCHOOL PASSING GOSPEL CHURCH TURN RIGHT USING SOMPUKANE ROAD TO E HIGH SCHOOL, PASSING EKUHLENGI HOSPITAL, ORIENT

		transport Department: Transport Province of KwaZulu-Natal		GAZETTE LGKZNG35-2023-NOV REGION: ALL
1)	Application Num	iber: APP0166602	2)	Gazette Number: LGKZNG35-2023-NOV
3)	Applicant: S ZUI ID NO. 97091567 Association: RE		4)	Applicant Address: INHLAZUKA LOCATION NHLAZUKA RICHMOND 3780
5)	Existing Licence ID NO. 60060953	9 Holder: MK ZUMA 90085	6)	Existing Licence Holder Address: PO BOX 67 MKHONTO STORE MID-ILLOVO KWAZULU-NATAL 3780
7)	Type of applicat	ion: NORMAL TRANSFER	8)	Operating Licence Number: LGKZN1203001474
9)	Vehicle Type: M	INIBUS	10)	1 X 13 (SEATED) + 0 (STANDING)
11)	Region: NINGIZI	MU 2		
12.1	FROM RANK OPI INTO THOMAS A	00049800 - REUNION RAILWAY RANK TO ISIPINGO 20SITE THE RAILWAY STATION ON M35 (OLD SOUTH VENUE TO THE ISIPINGO RANK AND RETURN, RIGHT AT REUNION STATION	I COAST ROAD) I INTO CHURCH	SOUTH TO ISIPINGO ON M35, RIGHT ALEXANDRA AVENUE, RIGHT LANE, LEFT OLD MAIN ROAD, BECOMING OLD SOUTH COAST
12.2	FROM REUNION	00049801 - REUNION HOSTEL RANK (UMLAZI GLEBE) HOSTEL TAXI RANK ON M35, ALONG M35 SOUTH TO IRCH LANE, LEFT OLD MAIN ROAD BECOMING OLD S	ALEXANDRA A	/ENUE TAXI RANK, AND RETURN, RIGHT INTO THOMAS AVENUE, OAD TO RANK AT REUNION HOSTEL RANK (UMLAZI GLEBE,
12.3	FROM REUNION JUNCTION WITH	0049802 - REUNION HOSTEL OR RAILWAY RANK TO M RAILWAY RANK, OLD SOUTH COAST ROAD RIGHT R PENDLEBURY ROAD, RIGHT PENDLEBURY ROAD, R OAD AND RETURN TO THE STARTING POINT ALONG	102 (SOUTH CO.	AST ROAD), LEFT GRIMSBY ROAD, LEFT LEICESTER ROAD TO ITS DAD AND TURN AROUND AT CLAIRWOOD HOSPITAL GATE LEFT D AND THE FORWARD JOURNEY IN REVERSE.
12.4	FROM STATION FREEWAY ON R		'S JUNCTION WI	102 LEFT INTO R102/ PROSPECTON ROAD, ACROSS THE TH JOYNER ROAD, RIGHT JOYNER ROAD, RIGHT TO ITS JUNCTION D SOUTH COAST ROAD.
12.5	FROM REUNION ON R102 TO ITS		TION WITH R102 ENUE EAST TO I	2, LEFT INTO R102/ PROSPECTON ROAD, ACROSS THE FREEWAY TS JUNCTION WITH JOYNER ROAD, CONTINUE ONTO JOYNER THE RANK ALONG R102, OLD SOUTH COAST ROAD.

		transport Department: Transport Province of KwaZulu-Natal		GAZETTE LGKZNG35-2023-NOV REGION: ALL		
1)	Application Nun	nber: APP0166786	2)	Gazette Number: LGKZNG35-2023-NOV		
3)	Applicant: LP Ki ID NO. 49111606 Association: UN		4)	Applicant Address: E848 HLABANGANE ROAD UMLAZI TOWNSHIP UMLAZI 4031		
	Existing Licence ID NO. NOT APP	• Holder: NOT APPLICABLE LICABLE	6)	Existing Licence Holder Address: NOT APPLICABLE		
7)	Type of applicat	ion: NEW OPERATING LICENCE	8)	Operating Licence Number: LGKZN1203001249		
9)	Vehicle Type: M	INIBUS	10)	1 X 15 (SEATED) + 0 (STANDING)		
,	Region: NINGIZI	MU 2				
12.1	FROM EMAWELE HIMALAYAS RO/ INTO POINT RO/ THE RANK IN RU FROM EMAWELL AND RETURN, T EZIMBUZINI TAX DURBAN TO UM ROAD, INTO CHI SOLOMON MAHI FROM EZIMBUZI	DOFF RAMP, RIGHT INTO HIMALAYAS ROAD, LEFT INTO C AD, RIGHT INTO BAY TERRACE, RIGHT INTO SHEPSTONE R' ISSELL STREET WENI TAXI RANK ALONG ANY OF THE ROUTES INTO AND AL URNING RIGHT INTO MANGOSUTHU HIGHWAY, LEFT INTO S I RANK AND RETURN TO EMAWELWENI TAXI RANK ALONG LAZI (A,B,C & W) "FROM THE TAXI RANK ON RUSSELL STRE EF ALBERT LUTHULI FREEWAY (M4), INTO MANGOSUTHU F LANGU ROAD, AND PROCEED ALONG ANY OF ROUTES IN R	HIEF ALE OAD, LEF SIBUSISC THE SAN EET, ALO HIGHWAY EVERSE FO SIBUS	NG RUSSELL STREET, LEFT INTO LEOPOLD STREET, INTO MARKET (M30) OFF RAMP, INTO MANGOSUTHU HIGHWAY, RIGHT INTO TO THE STARTING POINT. ISO MADAKANE ROAD, LEFT INTO MANGOSUTHU HIGHWAY,		
12.2	FROM EMAWELE)049307 - UMLAZI TO MANGOSUTHU HIGHWAY ENI TAXI RANK (ON ROAD 2003), ALONG ROAD 2003, RIGHT NTO VENIYENI, RIGHT INTO SOLOMON MAHLANGU, LEFT IN		ESSING MABASO ROAD, RIGHT INTO ROAD 336, RIGHT INTO ROAD GOSUTHU HIGHWAY.		
12.3	FROM EMAWEL	049308 - EMAWELENI TO MANGOSUTHU HIGHWAY VENI TAXI RANK (ON ROAD 2003) ALONG ROAD 2003, LEFT ANGU, LEFT INTO MANGOSUTHU HIGHWAY.	INTO VE	NIYENI ROAD, RIGHT INTO ROAD NO.403 AND RETURN, RIGHT INTO		
12.4	21004R2202IR00049310 - DURBAN TO UMLAZI (A,B,C & W) FROM THE TAXI RANK ON RUSSELL STREET, ALONG RUSSELL STREET, LEFT INTO LEOPOLD STREET, INTO MARKET ROAD, INTO CHIEF ALBERT LUTHULI FREEWAY (M4), INTO MANGOSUTHU HIGHWAY (M30) OFF RAMP, INTO MANGOSUTHU HIGHWAY, RIGHT INTO SOLOMON MAHLANGU ROAD, AND PROCEED ALONG ANY OF ROUTES (1) OR (2) IN REVERSE TO THE STARTING POINT. EZINMBUZINI TO UMLAZI (A, B, C & W) FROM EZIMBUZINI TAXI RANK, RIGHT INTO PRINCE MCWAYIZENI ROAD, INTO SIBUSISO MADAKANE ROAD, LEFT INTO MANGOSUTHU HIGHWAY, RIGHT INTO SOLOMON MAHLANGU ROAD, LEFT INTO VENIYENI ROAD AND PROCEED ALONG ROUTES (1) OR (2) TO THE STARTING POINT.					
12.5	FROM EMAWELE SOLOMON MAHA TURNING RIGHT		GOSUTHI AKANE R	I ROAD, RIGHT INTO ROAD 403 AND RETURN, RIGHT INTO J HIGHWAY, LEFT INTO PRINCE MSHIYENI HOSPITAL AND RETURN OAD INTO PRINCE MCWAYIZENI ROAD, PROCEED TO EZIMBUZINI		
12.6	220BG52206LS0	0192231 - EMAWELENI – DURBAN				
	INTO VEN YENI, HIMALAYA ROAD POINT ROAD, RI RUSSELL STREE CHIEF ALBERT L ROAD 304, ROAD	FROM EMAWELENI TAXI RANK ON ROAD 203 ALONG ROAD 203, RIGHT INTO BLESSING MABASO ROAD, RIGHT INTO ROAD 336, RIGHT INTO ROAD 304, INTO VEN YENI, RIGHT INTO SOLOM MAHLANGU, LEFT INTO MANGOSUTHU HIGHWAY ALONG MANGOSUTHU HIGH WAY INTO R102, LEFT INTO HIMALAYA ROAD OFF RAMP, RIGHT INTO HIMALAYA ROAD, LEFT INTO CHIEF ALBERT LUTHULI HIGHWAY (M4), RIGHT INTO WEST STREET, RIGHT POINT ROAD, RIGHT INTO BAY TERRISE, RIGHT INTO HIBEPSTONE ROAD, LEFT INTO PINE STREET, INTO RUSSELL STREET AND PROCEED TO RUSSELL STREET, RETURN AS FELLOW FROM TAXI RANK RUSSELL ALONG RUSSELL STREET, LEFT INTO LEPORD STREET INTO MARKET ROAD, INTO CHIEF ALBERT LUTHULI FREEWAY (M4) OFF RAMP INTO MANGOSUTHU HIGH WAY, RIGHT INTO SOLOMON MAHLANGU ROAD, INTO VEN YENI INTO ROAD 304, ROAD 336, INTO BLESSING MABASO ROAD INTO ROAD 203 EMAWELENI TAXI RANK.				
12.7	2202IR2202IR000)49311 - CONDITIONS:				
	2. ON THE INBO	JND TRIP TO DURBAN, NO PASSENGERS MAY BE PICKED L		(I RANK OR TAXI STOP, WHICH SHALL EXCLUDE BUS STOPS. UTE FROM ENTERING (M4) CHIEF ALBERT LUTHULI FREEWAY		
	UNTIL REACHIN	G RUSSELL STREET TAXI RANK RN TRIP TO UMLAZI, NO PASSENGERS MAY BE SET DOWN				
				EACHING MANGUSUTHU HIGHWAY.		
	SUPPLIED TO TH					
	5. WITHOUT HAV ACT 22 OF 2000, BE SUPPLIED TO	THE PICKING UP OR SETTING DOWN OF PASSENGERS ON	I ORS ON SUCH R	A COMMON ROUTE, AS CONTEMPLATED BY SECTION 88(2)(B) OF OUTE IS NOT PERMITTED. A COPY OF SUCH AGREEMENT MUST		
		HETHER ON – STREET OR OFF – STREET, ONLY THE TAXIS ESS VEHICLES MUST HOLD ELSEWHERE AT DESIGNATED H		IN BE ACCOMODATED IN THE DEMARCATED AREA MAY OCCUPY AREAS.		
		S OR LETTERS OF AUTHORITY MUST BE PRODUCED IN RE IES AND IN PARTICULAR INTER-PROVINCIAL DESTINATION		F ALL RANKS IN MUNICIPAL AREAS, IN PARTICULAR MAJOR		
	GOOD FAITH AN	D THAT SUCH ROUTE WILL BE INVALID SHOULD IT TRANSF	PIRE THA	CONDITION THAT IT HAS BEEN APPROVED AND ALLOCATED IN T THE ROUTE OR PORTION THEREOF WILL, OR HAS CAUSED VFORMATION SUPPLIED TO THE BOARD OR AS A RESULT OF AN E BOARD FOR CORRECTION.		
	9. THE VEHICLE	MUST BE COVERED BY MOTOR VEHICLE INSURANCE AS W	/ELL AS I	PERSONAL LIABILITY INSURANCE		

	Image: style="text-align: center;">transport Department: Transport Province of KwaZulu-Natal		GAZETTE LGKZNG35-2023-NOV REGION: ALL		
1)	Application Number: APP0166788	2)	Gazette Number: LGKZNG35-2023-NOV		
3)	Applicant: ZT MAKHATHINI ID NO. 8602135530082 Association: UNIVERSITY PARK LONG DISTANCE TAXI ASS.	4)	Applicant Address: 945 MIRIAM MAKEBA PLACE RIVERDENE NEWLANDS WEST DURBAN		
5)	Existing Licence Holder: NOT APPLICABLE ID NO. NOT APPLICABLE	6)	4037 Existing Licence Holder Address: NOT APPLICABLE		
7)	Type of application: NEW OPERATING LICENCE	8)	Operating Licence Number: LGKZN1303000195		
9)	Vehicle Type: MINIBUS	10)	1 X 15 (SEATED) + 0 (STANDING)		
11)	Region: DURBAN CENTRAL				
12.1	2206LS2207BP10053387 - DURBAN TO DANHAUSER. FROM UNIVERSITY PARK TAXI RANK , WARWICK , JOIN N3, TURN R1I AND ENTER NWAMDA LANE TAXI RANK.	03, JOIN PIETE	R ROAD, HELPMEKAAR, NEWCASTLE ROAD, ENTER DANHAUSER		
12.2	2206LS2202ER10053388 - DURBAN TO BERGVILLE. FROM UNIVERSITY PARK, LEFT WARWICK AVENUE JOIN N3, PASS L STREET AND BERGVILLE TAXI RANK.	ILTRA CITY, TU	RN LEFT R74 PASS WINTERTON STRAIGHT TO BERGVILLE, WEST		
12.3	21004R2207EP10053384 - DURBAN TO NKANDLA FROM UNIVERSITY PARK TAXI RANK NO. 233 IN DURBAN, TURN RIGHT TO WILLS ROAD, TURN LEFT TO WARWICK AVENUE, TURN LEFT TO CANNONGATE ROAD, RIGHT N3, RIGHT TO N2 STANGER, OFF RAMP TO DOKODWENI ON R66, TURN LEFT TO MELMOTH ON R34, TURN TO R68 AND PROCEED STRAIGHT TO NKANDLA ON R226, TURN LEFT TO P50/3 TO NKANDLA TAXI RANK OUTBOUND RETURN TO DURBAN, PASS MELMOTH, ESHOWE, PROCEED ON R66 TOWARDS DOKODWENI, TURN RIGHT TO R102, PASS MANDENI, STANGER, DROPPING OFF PASSENGERS, BACK TO R66,TURN RIGHT TO N2, TURN LEFT P445, RIGHT TO M4, PASS BALLITO TOWARDS DURBAN NORTH, GO THROUGH M4 TO STANGER STREET INTO PRINCE ALFRED STREET, TURN RIGHT TO ORDINANCE ROAD, PROCEED TO LEOPOLD STREET, LEFT TO MARKET ROAD, RIGHT INTO A SERVICE ROAD BEHIND ENGLISH MARKET, RIGHT AGAIN INTO SERVICE ROAD, INTO UNIVERSITY AVENUE, TURN RIGHT INTO UNIVERSITY PARK TAXI RANK IN DURBAN N				
12.4	2206LS2207GY10053385 - DURBAN TO NQUTU FROM UNIVERSITY PARK TAXI RANK NO. 233 IN DURBAN, TURN RIGHT TO WILLS ROAD, TURN LEFT TO WARWICK AVENUE, TURN LEFT TO CANNONGATE ROAD, RIGHT N3, RIGHT TO N2 STANGER, OFF RAMP TO DOKODWENI ON R66, TURN LEFT TO MELMOTH ON R34, TURN LEFT TO R68 TO BABANANGO, PROCEED TO NQUTU, OFFLOAD AT NQUTU TAXI RANK AND RETURN TO OUTBOUND				
	RETURN TO DURBAN, PASS MELMOTH AND ESHOWE, DROPPING OFF PASSENGERS, PROCEED ON R66 TOWARDS DOKODWENI, TURN RIGHT TO R102, PASS MANDENI, STANGER, MAY DROP OFF PASSENGERS, BACK TO R66, TURN RIGHT TO N2, PROCEED AND TURN LEFT P445, RIGHT M4, PA BALLITO TOWARDS DURBAN NORTH, GO THROUGH M4 TO STANGER STREET INTO PRINCE ALFRED STREET, TURN RIGHT TO ORDINANCE ROAD, PROCEED TO LEOPOLD STREET, TURN LEFT TO MARKET ROAD, RIGHT INTO A SERVICE ROAD, BEHIND ENGLISH MARKET, RIGHT AGAIN INTO A SERVICE ROAD INTO UNIVERSITY AVENUE. TURN RIGHT INTO UNIVERSITY PARK TAXI RANK IN DURBAN				
12.5	2206LS2202EN10053386 - DURBAN TO ESTCOURT				
	FROM UNIVERSITY PARK TAXI RANK NO. 233 IN DURBAN, TURN RIGH GATE ROAD, PROCEED TO N3, TOWARDS PIETERMARITZBURG, PAS ESTCOURT OFF RAMP SOUTH BOUND NO. 168, TURN RIGHT PASS M ALEXANDER STREET IN ESTCOURT, TURN LEFT TO ESTCOURT TAXI	S MOOI RIVER	TOLL PLAZA, PROCEED TO ESTCOURT ON N3, TURN LEFT ON R103 TO LORNE STREET, HARDING STREET, TURN LEFT TO		
	ALTERNATIVE AT MOOI-RIVER TURN LEFT TO MOOI-RIVER OFF RAMP THROUGH O PASS ENGEN GARAGE, OFFLOAD PASSENGERS AT MOOI-RIVER, PR AIRODROME, TURN RIGHT ON R103 TO ESTCOURT, LORNE STREET, ESTCOURT TAXI RANK AND RETURN TO DURBAN	OCEED ON OL	D MAIN ROAD TO ESTCOURT, PASS WILLOWGRANGE, PASS		
	OUTBOUND FROM ESTCOURT TAXI RANK, TURN RIGHT TO ALEXANDER STREET LEFT INTO LORNE STREET, PROCEED ON R103, TURN LEFT AT MIDV TO M31, OLD MAIN ROAD, PROCEED TO PINETOWN AND OFFLOAD P	VAY ON N3, TO	WARDS DURBAN, PASS HOWICK, DROPPING CAN BE DONE, LEFT		

		transport Department: Transport Province of KwaZulu-Natal		GAZETTE LGKZNG35-2023-NOV REGION: ALL	
1)	Application Nun	nber: APP0166759	2)	Gazette Number: LGKZNG35-2023-NOV	
3)	Applicant: SE D ID NO. 77010253 Association: FY		4)	Applicant Address: P O BOX 44075 BLUFF 4052	
5)	Existing Licence ID NO. NOT APP	e Holder: NOT APPLICABLE LICABLE	6)	Existing Licence Holder Address: NOT APPLICABLE	
7)	Type of applicat	ion: NEW OPERATING LICENCE	8)	Operating Licence Number: LGKZN1303001193	
9)	Vehicle Type: M	INIBUS	10)	1 X 15 (SEATED) + 0 (STANDING)	
11)	Region: DURBA	N CENTRAL			
12.1	1. FROM WARWU INKOSI LUTHULI LEFT TO PARSO BLUFF ROAD, RI RETURN THEN RIGHT TO MISSION ROAD, ROAD, LEFT TO LEFT TO EDWIN RANK.	THEN RIGHT TO TURNERS STREET INTO BLUFF ROAD, LEFT TO DONEGAL ROAD, RIGHT TO LIGHTHOUSE ROAD, LEFT TO BLUFF ROAD, LEFT TO OLD MISSION ROAD, RIGHT TO BRIGHTON ROAD, LEFT TO ETTRICK ROAD,LEFT TO POSTLOOPER ROAD, LEFT TO GRAYS INN ROAD, LEFT TO BRIGHTON ROAD, LEFT TO BLUFF ROAD, RIGHT TO SOUTH COAST ROAD - DROP OFF PASSENGERS AT RANK 93 IN CLAIRWOOD, RIGHT TO SOUTH COAST ROAD, LEFT TO EDWINSWALES DRIVE, RIGHT TO SARNIA ROAD, JOINING UMBILO ROAD, RIGHT TO BEREA ROAD LEFT TO WARWICK AVENUE INTO TAXI			
12.2	WARWICK AVEN LUTHULI FREEW PARSONS ROAD RIGHT TO LIGHT BLUFF ROAD, LE ROAD, LEFT TO TO BLUFF ROAD OFF RAMP TO V	(AY, LEFT TO EDWINSWALES DRIVE RIGHT TO DOONE R), LEFT TO TARA ROAD, LEFT TO GRAYS INN ROAD, RIGH HOUSE ROAD, LEFT TO ISLANDVIEW ROAD, END OF ISL FFT TO DONEGAL ROAD, RIGHT TO LIGHT HOUSE ROAD ETTRICK ROAD, LEFT TO POSTLOOPER ROAD, LEFT TO , LEFT TO EDWINSWALES DRIVE (WEST) THEN LEFT TO	OAD, AND 1 IT TO BRIG ANDVIEW (LEFT TO BL GREYS INN RECREATI(TO WILLIAMS ROAD, LEFT INTO MOORE ROAD, JOINING M4 INKOSI HEN INTO BRIGHTON ROAD, RIGHT TO WADE ROAD, LEFT TO HTON ROAD, LEFT TO OLD MISSION ROAD, RIGHT TO BLUFF ROAD, JRCLE TURN BACK, THEN RIGHT TO TURNERS STREETINTO UFF ROAD, LEFT TO OLD MISSION ROAD, RIGHT TO BRIGHTON ROAD,LEFT TO BRIGHTON ROAD, RIGHT TO BOON ROAD RIGHT N ROAD PROCEEDING ONTO M4 INKOSI LUTHULI FREEWAY THEN O POINT ROAD LEFT TO SHEPSTONE ROAD LEFT TO SMITH	
12.3	FROM WARWICH JOINING M4 INK ROAD LEFT TO F PLACE, LEFT TO ROAD, LEFT TO TO BLUFF ROAD OFF RAMP TO V	OSI LUTHULI FREEWAY, LEFT TO EDWINSWALES DRIVE, PARSONS ROAD, RIGHT TO TARA ROAD, LEFT TO OSLEN MARINE DRIVE PROCEEDING TO LIGHTHOUSE ROAD, ETTRICK ROAD, LEFT TO POSTLOOPER ROAD, LEFT TO , LEFT TO EDWIN SWALES DRIVE (WEST) THEN LEFT TO	RIGHT TO I I ROAD, RIG EFT TO BLU GREYS INN RECREATI	ROAD, RIGHT TO WILLIAMS ROAD, LEFT INTO MOORE ROAD, DOON ROAD, AND THEN INTO BRIGHTON ROAD, RIGHT TO WADE HIT TO KINGSLEY ROAD, LEFT TO HIGHBURY ROAD, INTO ROBERT IFF ROAD, LEFT TO OLD MISSION ROAD, RIGHT TO BRIGHTON ROAD, LEFT TO BRIGHTON ROAD, RIGHT TO DOON ROAD RIGHT ON ROAD PROCEEDING ONTO M4 INKOSI LUTHULI FREEWAY THEN O POINT ROAD LEFT TO SHEPSTONE ROAD LEFT TO SMITH	
12.4	FROM HOLDING) TO IRAN ROAD, LEFT TO BAYHEAD ROAD, RIGHT TO SOUTH O WARWICK AVENUE AND PROCEED TO WARWICK AVENUE TAXI	

		transport Department: Transport Province of KwaZulu-Natal		GAZETTE LGKZNG35-2023-NOV REGION: ALL
1)	Application Nur	nber: APP0166811	2)	Gazette Number: LGKZNG35-2023-NOV
3)	Applicant: VL D ID NO. 79091656 Association: FY		4)	Applicant Address: P.O. BOX 4475 BLUFF 4052
5)	Existing Licence ID NO. NOT APP	e Holder : NOT APPLICABLE ² LICABLE	6)	Existing Licence Holder Address: NOT APPLICABLE
7)	Type of applicat	tion: NEW OPERATING LICENCE	8)	Operating Licence Number: LGKZN1303001191
9)	Vehicle Type: M	INIBUS TAXI	10)	1 X 9-16 (SEATED) + 0 (STANDING)
11)	Region: DURBA	N CENTRAL		
12.1	1. FROM WARW INKOSI LUTHUL LEFT TO PARSC BLUFF ROAD, R RETURN THEN RIGHT TO MISSION ROAD, ROAD, LEFT TO LEFT TO EDWIN RANK.	I FREEWAY, LEFT TO EDWIN SWALES DRIVE RIGHT TO INS ROAD, LEFT TO TARA ROAD, LEFT TO GRAYS INN I GHT TO LIGHTHOUSE ROAD, LEFT TO ISLANDVIEW RO TURNERS STREET INTO BLUFF ROAD, LEFT TO DONE RIGHT TO BRIGHTON ROAD, LEFT TO ETTRICK ROAD, BLUFF ROAD, RIGHT TO SOUTH COAST ROAD - DROP SWALES DRIVE, RIGHT TO SARNIA ROAD, JOINING UM	DOON ROAD ROAD, RIGHT DAD, END TO GGAL ROAD, R LEFT TO POS OFF PASSEN	VILLIAMS ROAD, LEFT INTO MOORE ROAD INTO THE ON RAMP, M4 , AND THEN LEFT TO BRIGHTON ROAD, RIGHT TO WADE ROAD, TO BRIGHTON ROAD, LEFT TO OLD MISSION ROAD, RIGHT TO SLANDVIEW CIRCLE. IGHT TO LIGHTHOUSE ROAD, LEFT TO BLUFF ROAD, LEFT TO OLD TLOOPER ROAD, LEFT TO GRAYS INN ROAD, LEFT TO BRIGHTON GERS AT RANK 93 IN CLAIRWOOD, RIGHT TO SOUTH COAST ROAD, IGHT TO BEREA ROAD LEFT TO WARWICK AVENUE INTO TAXI
12.2	WARWICK AVEN LUTHULI FREEV PARSONS ROAL RIGHT TO LIGHT BLUFF ROAD, LE ROAD, LEFT TO TO BLUFF ROAL OFF RAMP TO V	VAY, LEFT TO EDWINSWALES DRIVE RIGHT TO DOONE), LEFT TO TARA ROAD, LEFT TO GRAYS INN ROAD, RI HOUSE ROAD, LEFT TO ISLANDVIEW ROAD, END OF I EFT TO DONEGAL ROAD, RIGHT TO LIGHT HOUSE ROA ETTRICK ROAD, LEFT TO POSTLOOPER ROAD, LEFT T), LEFT TO EDWINSWALES DRIVE (WEST) THEN LEFT T	ROAD, AND GHT TO BRIG ISLANDVIEW D LEFT TO BL O GREYS INN O RECREATIO	TO WILLIAMS ROAD, LEFT INTO MOORE ROAD, JOINING M4 INKOSI HEN INTO BRIGHTON ROAD, RIGHT TO WADE ROAD, LEFT TO HTON ROAD, LEFT TO OLD MISSION ROAD, RIGHT TO BLUFF ROAD, JRCLE TURN BACK, THEN RIGHT TO TURNERS STREETINTO UFF ROAD, LEFT TO OLD MISSION ROAD, RIGHT TO BRIGHTON ROAD,LEFT TO BRIGHTON ROAD, RIGHT TO BOON ROAD RIGHT N ROAD PROCEEDING ONTO M4 INKOSI LUTHULI FREEWAY THEN O POINT ROAD LEFT TO SHEPSTONE ROAD LEFT TO SMITH
12.3	FROM WARWICI JOINING M4 INK ROAD LEFT TO I PLACE, LEFT TO ROAD, LEFT TO TO BLUFF ROAE OFF RAMP TO V	OSI LUTHULI FREEWAY, LEFT TO EDWINSWALES DRIV PARSONS ROAD, RIGHT TO TARA ROAD, LEFT TO OSL 0) MARINE DRIVE PROCEEDING TO LIGHTHOUSE ROAD ETTRICK ROAD, LEFT TO POSTLOOPER ROAD, LEFT 0), LEFT TO EDWIN SWALES DRIVE (WEST) THEN LEFT	E, RIGHT TO EN ROAD, RIC , LEFT TO BLU O GREYS INN TO RECREATI	ROAD, RIGHT TO WILLIAMS ROAD, LEFT INTO MOORE ROAD, JOON ROAD, AND THEN INTO BRIGHTON ROAD, RIGHT TO WADE IHT TO KINGSLEY ROAD, LEFT TO HIGHBURY ROAD, INTO ROBERT IFF ROAD, LEFT TO OLD MISSION ROAD, RIGHT TO BRIGHTON ROAD, LEFT TO BRIGHTON ROAD, RIGHT TO DON ROAD RIGHT ON ROAD PROCEEDING ONTO M4 INKOSI LUTHULI FREEWAY THEN O POINT ROAD LEFT TO SHEPSTONE ROAD LEFT TO SMITH
12.4	FROM HOLDING			TO IRAN ROAD, LEFT TO BAYHEAD ROAD, RIGHT TO SOUTH O WARWICK AVENUE AND PROCEED TO WARWICK AVENUE TAXI

-

		transport Department: Transport Province of KwaZulu-Natal		GAZETTE LGKZNG35-2023-NOV REGION: ALL		
1)	Application Nur	nber: APP0166610	2)	Gazette Number: LGKZNG35-2023-NOV		
3)	Applicant: SM N ID NO. 7705075 Association: SC		4)	Applicant Address: 59 ST ANDREWS DURBAN 4001		
5)	Existing Licenc ID NO. NOT APP	e Holder: NOT APPLICABLE °LICABLE	6)	Existing Licence Holder Address: NOT APPLICABLE		
7)	Type of applicat	tion: NEW OPERATING LICENCE	8)	Operating Licence Number: NOTAVAILABLE		
9)	Vehicle Type: M	IINIBUS	10)	1 X 15 (SEATED) + 0 (STANDING)		
11)	Region: DURBA	N CENTRAL				
12.1	FROM LONG DI BECOMING N2 F	0055768 - DURBAN TO STERKSPRUIT STANCE TAXI RANK (NATAL TECHNIKON CORNER SMITH PROCEEDING WITH R61, TURN RIGHT AT MAGUSHENI, PA RETURN USING THE SAME ROUTE.	STREET) II ASS MT FRE	N THE CITY OF DURBAN (KZN), INTO MOORE ROAD, JOINING M4 RE, UMTATA, PASS ENGCOBO, TURN RIGHT UP TO STERSPRUIT		
12.2	FROM LONG DIS	0055759 - DURBAN TO LIBODE STANCE TAXI RANK (NATAL TECHNICON CORNER SMITH ROCEEDING WITH R61 TO LIBODE. RETURN ROUTE SAM	STREET), II IE AS PER F	N THE CITY OF DURBAN (KZN), INTO MOORE ROAD, JOIN M4 WHICH ORWARD ROUTE.		
12.3	2206LS32035310	0055761 - DURBAN TO TABANKULU.				
	BECOMING N2, ROUTE SAME A	PROCEEDING WITH R61, TURN RIGHT AT MAGUSHENI, P, S FORWARD ROUTE.	ASS MT. ÁL	N THE CITY OF DURBAN (KZN) INTO MOORE ROAD, JOINING M4, YLIFF, TURN LEFT AT PHUTHI PROCEED TO TABANKULU. RETURN		
	PASSING THE E			E ROUTE. RETURN ROUTE DROP OFF PASSENGERS AFTER SS THERE IS AN AGREEMENT WITH THE ASSOCIATION OPERATING		
12.4	FORWARD DUF JOINING M4 WH RANK.			TH STREET) IN THE CITY OF DURBAN (KZN) INTO MOORE ROAD, SHENI, PASS FLAGSTAFF, LUSIKISIKI UP TO PORT ST. JOHNS TAXI		
12.5		055754 - DURBAN TO LUSIKISIKI.				
	FROM LONG DISTANCE TAXI RANK NO LOGINIDINI. FROM LONG DISTANCE TAXI RANK (NATAL TECHNIKON CORNER SMITH STREET) IN THE CITY OF DURBAN (KZN) INTO MOORE ROAD JOINING M4, WHICH BECOMES N2, THEN PROCEED WITH R61 UP TO LUSIKISIKI TAXI RANK. RETURN SAME AS PER FORWARD ROUTE. RESTRICTIONS: NO PASSENGERS BE PICKED UP ALONG THE ROUTE ON FORWARD ROUTE. ON RETURN ROUTE NO PASSENGERS BE PICKED UP AFTER CROSSING THE BOARDER OF EASTERN CAPE, PASSENGERS MAY BE ONLY DROPPED OFF.					
12.6	FROM LONG DIS	055758 - DURBAN TO FLAGSTAFF STANCE TAXI RANK (NATAL TECHNIKON CORNER SMITH PROCEEDING WITH R61, TURN LEFT AT MAGUSHENI UP		N THE CITY OF DURBAN (KZN), INTO MOORE ROAD, JOINING M4, AFF, AND RETURN USING THE SAME ROUTE		
12.7	2206LS32041410055766 - DURBAN TO QUEENSTOWN FROM LONG DISTANCE TAXI RANK (NATAL TECKNIKON, CORNER SMITH STREET), IN THE CITY OF DURBAN (KZN) INTO MOORE ROAD, JOINING M4, BECOMING N2, PROCEEDING WITH R61, TURN RIGHT AT MAGUSHENI, PASS MT. FRERE, UMTATA, PASS ENGCOBO UP TO QUEENSTOWN.RETURN ROUTESAME AS PER FORWARD ROUTE.					
12.8	2206LS3204KM1	0055764 - 6. DURBAN TO KING WILLIAMSTOWN.				
	BECOMING N2, ENTER KING WI	PROCEED WITH R61, TURN RIGHT AT MAGUSHENI, PASS LLIAMS TOWN APPROVED TAXI RANK.		I THE CITY OF DURBAN (KZN) INTO MOORE ROAD, JOINING M4, . UMTATA, BUTTERWORTH, KEI RIVER, TURN RIGHT PASS KOMGA,		
	RETURN ROUTE SAME AS PER F	ORWARD ROUTE.				

		transport Department:		GAZETTE
4		Transport Province of KwaZulu-Natal		REGION: ALL
1)	Application Nur	nber: APP0166612	2)	Gazette Number: LGKZNG35-2023-NOV
3)	Applicant: SN N ID NO. 68032154 Association: SC		4)	Applicant Address: D2015 SANGWANA ROAD KWAMASHU 4360
5)	Existing Licenc ID NO. NOT APP	e Holder: NOT APPLICABLE PLICABLE	6)	Existing Licence Holder Address: NOT APPLICABLE
7)	Type of applicat	tion: NEW OPERATING LICENCE	8)	Operating Licence Number: NOTAVAILABLE
9)	Vehicle Type: M		10)	1 X 15 (SEATED) + 0 (STANDING)
11)	Region: DURBA	N CENTRAL		
12.1	FROM LONG DI BECOMING N2 F	0055768 - DURBAN TO STERKSPRUIT STANCE TAXI RANK (NATAL TECHNIKON CORNER SMI 'ROCEEDING WITH R61, TURN RIGHT AT MAGUSHENI, RETURN USING THE SAME ROUTE.	TH STREET) I PASS MT FRE	N THE CITY OF DURBAN (KZN), INTO MOORE ROAD, JOINING M4 ERE, UMTATA, PASS ENGCOBO, TURN RIGHT UP TO STERSPRUIT
12.2	FROM LONG DIS	0055759 - DURBAN TO LIBODE STANCE TAXI RANK (NATAL TECHNICON CORNER SMI PROCEEDING WITH R61 TO LIBODE. RETURN ROUTE S.	TH STREET), I AME AS PER I	N THE CITY OF DURBAN (KZN), INTO MOORE ROAD, JOIN M4 WHICH FORWARD ROUTE.
12.3	2206LS32035310	0055761 - DURBAN TO TABANKULU.		
	BECOMING N2,			IN THE CITY OF DURBAN (KZN) INTO MOORE ROAD, JOINING M4, YLIFF, TURN LEFT AT PHUTHI PROCEED TO TABANKULU. RETURN
	PASSING THE E			IE ROUTE. RETURN ROUTE DROP OFF PASSENGERS AFTER SS THERE IS AN AGREEMENT WITH THE ASSOCIATION OPERATING
12.4	FORWARD DUF			ITH STREET) IN THE CITY OF DURBAN (KZN) INTO MOORE ROAD, ISHENI, PASS FLAGSTAFF, LUSIKISIKI UP TO PORT ST. JOHNS TAXI
		SAME AS PER FORWARD ROUTE.		
12.5	2206LS3203IY10	055754 - DURBAN TO LUSIKISIKI.		
	WHICH BECOME RESTRICTIONS:	ES N2, THEN PROCEED WITH R61 UP TO LUSIKISIKI TA NO PASSENGERS BE PICKED UP ALONG THE ROUTE	XI RANK. RÉT ON FORWAR	
12.6	FROM LONG DIS	055758 - DURBAN TO FLAGSTAFF STANCE TAXI RANK (NATAL TECHNIKON CORNER SMIT PROCEEDING WITH R61, TURN LEFT AT MAGUSHENI L	TH STREET), I JP TO FLAGST	N THE CITY OF DURBAN (KZN), INTO MOORE ROAD, JOINING M4, FAFF, AND RETURN USING THE SAME ROUTE
12.7	FROM LONG DIS BECOMING N2,	0055766 - DURBAN TO QUEENSTOWN STANCE TAXI RANK (NATAL TECKNIKON, CORNER SMI PROCEEDING WITH R61, TURN RIGHT AT MAGUSHENI S PER FORWARD ROUTE.	TH STREET), , PASS MT. FF	IN THE CITY OF DURBAN (KZN) INTO MOORE ROAD, JOINING M4, RERE, UMTATA, PASS ENGCOBO UP TO QUEENSTOWN.RETURN
12.8	2206LS3204KM1	0055764 - 6. DURBAN TO KING WILLIAMSTOWN.		
	BECOMING N2, ENTER KING WI	PROCEED WITH R61, TURN RIGHT AT MAGUSHENI, PA LLIAMS TOWN APPROVED TAXI RANK.		N THE CITY OF DURBAN (KZN) INTO MOORE ROAD, JOINING M4, - UMTATA, BUTTERWORTH, KEI RIVER, TURN RIGHT PASS KOMGA,
	RETURN ROUTE SAME AS PER F	E ORWARD ROUTE.		

2	transport			
2	Transport Province of KwaZulu-Natal		LGKZNG35-2023-NOV REGION: ALL	
1)	Application Number: APP0166614	2)	Gazette Number: LGKZNG35-2023-NOV	
3)	Applicant: SN NGCOBO ID NO. 6803215458085 Association: SONKE LONG DISTANCE TAXI ASSOCIATION	4)	Applicant Address: D2015 SANGWANA ROAD KWAMASHU 4360	
5)	Existing Licence Holder: NOT APPLICABLE ID NO. NOT APPLICABLE	6)	Existing Licence Holder Address: NOT APPLICABLE	
7)	Type of application: NEW OPERATING LICENCE	8)	Operating Licence Number: NOTAVAILABLE	
9)	Vehicle Type: MINIBUS	10)	1 X 15 (SEATED) + 0 (STANDING)	
11)	Region: DURBAN CENTRAL			
12.1	21004R3202M910055768 - DURBAN TO STERKSPRUIT FROM LONG DISTANCE TAXI RANK (NATAL TECHNIKON CORNER S BECOMING N2 PROCEEDING WITH R61, TURN RIGHT AT MAGUSHEI TAXI RANK AND RETURN USING THE SAME ROUTE.	MITH STREET) I NI, PASS MT FRE	N THE CITY OF DURBAN (KZN), INTO MOORE ROAD, JOINING M4 ERE, UMTATA, PASS ENGCOBO, TURN RIGHT UP TO STERSPRUIT	
12.2	2206LS3202Y710055759 - DURBAN TO LIBODE FROM LONG DISTANCE TAXI RANK (NATAL TECHNICON CORNER SMITH STREET), IN THE CITY OF DURBAN (KZN), INTO MOORE ROAD, JOIN M4 WHICH BECOMES N2, PROCEEDING WITH R61 TO LIBODE. RETURN ROUTE SAME AS PER FORWARD ROUTE.			
12.3	2206LS32035310055761 - DURBAN TO TABANKULU.			
	FROM LONG DISTANCE TAXI RANK (NATAL TECHNIKON CORNER S BECOMING N2, PROCEEDING WITH R61, TURN RIGHT AT MAGUSHE ROUTE SAME AS FORWARD ROUTE.			
	RESTRICTIONS:ON FORWARD ROUTE NO PASSENGERS BE CONVI PASSING THE EASTERN CAPE BOARDER, BUT NO PICK UP OF PASS IN THE AREA (NLTTA SECTION 88)		E ROUTE. RETURN ROUTE DROP OFF PASSENGERS AFTER SS THERE IS AN AGREEMENT WITH THE ASSOCIATION OPERATING	
12.4	2206LS3203GK10055756 - DURBAN TO PORT ST. JOHNS. FORWARD DURBAN LONG DISTANCE TAXI RANK (NATAL TECKNIKO JOINING M4 WHICH BECOMES N2, THEN PROCEED WITH R61, TURN RANK.			
12.5	RETURN ROUTE SAME AS PER FORWARD ROUTE. 2206LS3203IY10055754 - DURBAN TO LUSIKISIKI.			
12.5	FROM LONG DISTANCE TAXI RANK (NATAL TECHNIKON CORNER S WHICH BECOMES N2, THEN PROCEED WITH R61 UP TO LUSIKISIKI RESTRICTIONS: NO PASSENGERS BE PICKED UP ALONG THE ROU ON RETURN ROUTE NO PASSENGERS BE PICKED UP AFTER CROS OFF.	TAXI RANK. RET	TURN SAME AS PER FORWARD ROUTE. D ROUTE.	
12.6	2206LS3203JI10055758 - DURBAN TO FLAGSTAFF FROM LONG DISTANCE TAXI RANK (NATAL TECHNIKON CORNER SI BECOMING N2, PROCEEDING WITH R61, TURN LEFT AT MAGUSHEN			
12.7	2206LS32041410055766 - DURBAN TO QUEENSTOWN FROM LONG DISTANCE TAXI RANK (NATAL TECKNIKON, CORNER S BECOMING N2, PROCEEDING WITH R61, TURN RIGHT AT MAGUSHE ROUTESAME AS PER FORWARD ROUTE.			
12.8	2206LS3204KM10055764 - 6. DURBAN TO KING WILLIAMSTOWN.			
	FROM LONG DISTANCE TAXI RANK (NATAL TECHNIKON CORNER SI BECOMING N2, PROCEED WITH R61, TURN RIGHT AT MAGUSHENI, ENTER KING WILLIAMS TOWN APPROVED TAXI RANK.			
	RETURN ROUTE SAME AS PER FORWARD ROUTE.			

2		transport Department:		GAZETTE
4		Transport Province of KwaZulu-Natal		REGION: ALL
1)	Application Nur	nber: APP0166546	2)	Gazette Number: LGKZNG35-2023-NOV
3)	Applicant: SN N ID NO. 68032154 Association: SC		4)	Applicant Address: D2015 SANGWANA ROAD KWAMASHU 4360
5)	Existing Licenc ID NO. NOT APP	e Holder: NOT APPLICABLE PLICABLE	6)	Existing Licence Holder Address: NOT APPLICABLE
7)		tion: NEW OPERATING LICENCE	8)	Operating Licence Number: NOTAVAILABLE
9)	Vehicle Type: M		10)	1 X 15 (SEATED) + 0 (STANDING)
11)	Region: DURBA	N CENTRAL		
12.1	FROM LONG DI BECOMING N2 F	0055768 - DURBAN TO STERKSPRUIT STANCE TAXI RANK (NATAL TECHNIKON CORNER SMI' PROCEEDING WITH R61, TURN RIGHT AT MAGUSHENI, RETURN USING THE SAME ROUTE.	TH STREET) I PASS MT FRE	N THE CITY OF DURBAN (KZN), INTO MOORE ROAD, JOINING M4 ERE, UMTATA, PASS ENGCOBO, TURN RIGHT UP TO STERSPRUIT
12.2	FROM LONG DIS	0055759 - DURBAN TO LIBODE STANCE TAXI RANK (NATAL TECHNICON CORNER SMIT PROCEEDING WITH R61 TO LIBODE. RETURN ROUTE S/	TH STREET), I AME AS PER I	N THE CITY OF DURBAN (KZN), INTO MOORE ROAD, JOIN M4 WHICH FORWARD ROUTE.
12.3	2206LS32035310	0055761 - DURBAN TO TABANKULU.		
	BECOMING N2,			IN THE CITY OF DURBAN (KZN) INTO MOORE ROAD, JOINING M4, YLIFF, TURN LEFT AT PHUTHI PROCEED TO TABANKULU. RETURN
	PASSING THE E			IE ROUTE. RETURN ROUTE DROP OFF PASSENGERS AFTER SS THERE IS AN AGREEMENT WITH THE ASSOCIATION OPERATING
12.4	FORWARD DUF JOINING M4 WH RANK.	ICH BECOMES N2, THEN PROCEED WITH R61, TURN LE		ITH STREET) IN THE CITY OF DURBAN (KZN) INTO MOORE ROAD, ISHENI, PASS FLAGSTAFF, LUSIKISIKI UP TO PORT ST. JOHNS TAXI
		SAME AS PER FORWARD ROUTE.		
12.5	2206LS3203IY10	055754 - DURBAN TO LUSIKISIKI.		
	WHICH BECOME RESTRICTIONS:	ES N2, THEN PROCEED WITH R61 UP TO LUSIKISIKI TA NO PASSENGERS BE PICKED UP ALONG THE ROUTE	XI RANK. RÉT ON FORWAR	
12.6	FROM LONG DIS	055758 - DURBAN TO FLAGSTAFF STANCE TAXI RANK (NATAL TECHNIKON CORNER SMIT PROCEEDING WITH R61, TURN LEFT AT MAGUSHENI U	TH STREET), I P TO FLAGST	N THE CITY OF DURBAN (KZN), INTO MOORE ROAD, JOINING M4, IAFF, AND RETURN USING THE SAME ROUTE
12.7	FROM LONG DIS BECOMING N2,	0055766 - DURBAN TO QUEENSTOWN STANCE TAXI RANK (NATAL TECKNIKON, CORNER SMI' PROCEEDING WITH RG1, TURN RIGHT AT MAGUSHENI, S PER FORWARD ROUTE.	TH STREET), PASS MT. FF	IN THE CITY OF DURBAN (KZN) INTO MOORE ROAD, JOINING M4, RERE, UMTATA, PASS ENGCOBO UP TO QUEENSTOWN.RETURN
12.8	2206LS3204KM1	0055764 - 6. DURBAN TO KING WILLIAMSTOWN.		
	BECOMING N2, ENTER KING WI	PROCEED WITH R61, TURN RIGHT AT MAGUSHENI, PA LLIAMS TOWN APPROVED TAXI RANK.		N THE CITY OF DURBAN (KZN) INTO MOORE ROAD, JOINING M4, F. UMTATA, BUTTERWORTH, KEI RIVER, TURN RIGHT PASS KOMGA,
	RETURN ROUTE SAME AS PER F	E ORWARD ROUTE.		

-

		transport Department: Transport Province of KwaZulu-Natal		GAZETTE LGKZNG35-2023-NOV REGION: ALL		
1)	Application Nu	mber: APP0166617	2)	Gazette Number: LGKZNG35-2023-NOV		
3)	Applicant: SD F ID NO. 6712135 Association: So		4)	Applicant Address: PO BOX 61174 BISHOPSGATE 4008		
5)	Existing Licence ID NO. NOT API	æ Holder: NOT APPLICABLE PLICABLE	6)	Existing Licence Holder Address: NOT APPLICABLE		
7)	Type of applica	tion: NEW OPERATING LICENCE	8)	Operating Licence Number: NOTAVAILABLE		
9)	Vehicle Type: N	IINIBUS	10)	1 X 15 (SEATED) + 0 (STANDING)		
11)	Region: DURBA	AN CENTRAL				
12.1	FROM LONG D BECOMING N2	10055768 - DURBAN TO STERKSPRUIT ISTANCE TAXI RANK (NATAL TECHNIKON CORNER SM PROCEEDING WITH R61, TURN RIGHT AT MAGUSHENI,) RETURN USING THE SAME ROUTE.	ITH STREET) IN PASS MT FRE	I THE CITY OF DURBAN (KZN), INTO MOORE ROAD, JOINING M4 RE, UMTATA, PASS ENGCOBO, TURN RIGHT UP TO STERSPRUIT		
12.2	FROM LONG DI	0055759 - DURBAN TO LIBODE STANCE TAXI RANK (NATAL TECHNICON CORNER SMI PROCEEDING WITH R61 TO LIBODE. RETURN ROUTE S	TH STREET), II AME AS PER F	N THE CITY OF DURBAN (KZN), INTO MOORE ROAD, JOIN M4 WHICH ORWARD ROUTE.		
12.3	2206LS3203531	0055761 - DURBAN TO TABANKULU.				
	BECOMING N2,			N THE CITY OF DURBAN (KZN) INTO MOORE ROAD, JOINING M4, YLIFF, TURN LEFT AT PHUTHI PROCEED TO TABANKULU. RETURN		
	PASSING THE E			E ROUTE. RETURN ROUTE DROP OFF PASSENGERS AFTER SS THERE IS AN AGREEMENT WITH THE ASSOCIATION OPERATING		
12.4	FORWARD DUI JOINING M4 WH RANK.			TH STREET) IN THE CITY OF DURBAN (KZN) INTO MOORE ROAD, SHENI, PASS FLAGSTAFF, LUSIKISIKI UP TO PORT ST. JOHNS TAXI		
12.5	2206LS3203IY10	0055754 - DURBAN TO LUSIKISIKI.				
	FROM LONG DISTANCE TAXI RANK (NATAL TECHNIKON CORNER SMITH STREET) IN THE CITY OF DURBAN (KZN) INTO MOORE ROAD JOINING M4, WHICH BECOMES N2, THEN PROCEED WITH R61 UP TO LUSIKISIKI TAXI RANK. RETURN SAME AS PER FORWARD ROUTE. RESTRICTIONS: NO PASSENGERS BE PICKED UP ALONG THE ROUTE ON FORWARD ROUTE. ON RETURN ROUTE NO PASSENGERS BE PICKED UP AFTER CROSSING THE BOARDER OF EASTERN CAPE, PASSENGERS MAY BE ONLY DROPPED OFF.					
12.6	FROM LONG DI	1055758 - DURBAN TO FLAGSTAFF STANCE TAXI RANK (NATAL TECHNIKON CORNER SMI PROCEEDING WITH R61, TURN LEFT AT MAGUSHENI (I THE CITY OF DURBAN (KZN), INTO MOORE ROAD, JOINING M4, AFF, AND RETURN USING THE SAME ROUTE		
12.7	2206LS32041410055766 - DURBAN TO QUEENSTOWN FROM LONG DISTANCE TAXI RANK (NATAL TECKNIKON, CORNER SMITH STREET). IN THE CITY OF DURBAN (KZN) INTO MOORE ROAD, JOINING M4, BECOMING N2, PROCEEDING WITH R61, TURN RIGHT AT MAGUSHENI, PASS MT. FRERE, UMTATA, PASS ENGCOBO UP TO QUEENSTOWN.RETURN ROUTESAME AS PER FORWARD ROUTE.					
12.8	2206LS3204KM	10055764 - 6. DURBAN TO KING WILLIAMSTOWN.				
	BECOMING N2,			THE CITY OF DURBAN (KZN) INTO MOORE ROAD, JOINING M4, . UMTATA, BUTTERWORTH, KEI RIVER, TURN RIGHT PASS KOMGA,		
	RETURN ROUT SAME AS PER F	E FORWARD ROUTE.				

		transport Department:		GAZETTE
4		Transport Province of KwaZulu-Natal		REGION: ALL
1)	Application Nur	nber: APP0166620	2)	Gazette Number: LGKZNG35-2023-NOV
3)	Applicant: SD K ID NO. 67121359 Association: SC		4)	Applicant Address: PO BOX 61174 BISHOPSGATE 4008
5)	Existing Licenc ID NO. NOT APP	e Holder: NOT APPLICABLE PLICABLE	6)	Existing Licence Holder Address: NOT APPLICABLE
7)	Type of application	tion: NEW OPERATING LICENCE	8)	Operating Licence Number: NOTAVAILABLE
9)	Vehicle Type: M		10)	1 X 15 (SEATED) + 0 (STANDING)
11)	Region: DURBA	N CENTRAL		
12.1	FROM LONG DI BECOMING N2 F	0055768 - DURBAN TO STERKSPRUIT STANCE TAXI RANK (NATAL TECHNIKON CORNER SMI 'ROCEEDING WITH R61, TURN RIGHT AT MAGUSHENI, RETURN USING THE SAME ROUTE.	TH STREET) I PASS MT FRE	N THE CITY OF DURBAN (KZN), INTO MOORE ROAD, JOINING M4 ERE, UMTATA, PASS ENGCOBO, TURN RIGHT UP TO STERSPRUIT
12.2	FROM LONG DIS	0055759 - DURBAN TO LIBODE STANCE TAXI RANK (NATAL TECHNICON CORNER SMI' PROCEEDING WITH R61 TO LIBODE. RETURN ROUTE S.		N THE CITY OF DURBAN (KZN), INTO MOORE ROAD, JOIN M4 WHICH FORWARD ROUTE.
12.3	2206LS32035310	0055761 - DURBAN TO TABANKULU.		
	BECOMING N2,			IN THE CITY OF DURBAN (KZN) INTO MOORE ROAD, JOINING M4, YLIFF, TURN LEFT AT PHUTHI PROCEED TO TABANKULU. RETURN
	PASSING THE E			IE ROUTE. RETURN ROUTE DROP OFF PASSENGERS AFTER SS THERE IS AN AGREEMENT WITH THE ASSOCIATION OPERATING
12.4	FORWARD DUF JOINING M4 WH RANK.	ICH BECOMES N2, THEN PROCEED WITH R61, TURN L		ITH STREET) IN THE CITY OF DURBAN (KZN) INTO MOORE ROAD, ISHENI, PASS FLAGSTAFF, LUSIKISIKI UP TO PORT ST. JOHNS TAXI
		SAME AS PER FORWARD ROUTE.		
12.5	FROM LONG DIS WHICH BECOME RESTRICTIONS	ES N2, THEN PROCEED WITH R61 UP TO LUSIKISIKI TA	XI RANK. RÉT ON FORWAR	N THE CITY OF DURBAN (KZN) INTO MOORE ROAD JOINING M4, TURN SAME AS PER FORWARD ROUTE. 10 ROUTE. DER OF EASTERN CAPE, PASSENGERS MAY BE ONLY DROPPED
12.6	FROM LONG DIS	055758 - DURBAN TO FLAGSTAFF STANCE TAXI RANK (NATAL TECHNIKON CORNER SMIT PROCEEDING WITH R61, TURN LEFT AT MAGUSHENI L	TH STREET), I JP TO FLAGST	N THE CITY OF DURBAN (KZN), INTO MOORE ROAD, JOINING M4, AFF, AND RETURN USING THE SAME ROUTE
12.7	FROM LONG DIS BECOMING N2,	0055766 - DURBAN TO QUEENSTOWN STANCE TAXI RANK (NATAL TECKNIKON, CORNER SMI PROCEEDING WITH R61, TURN RIGHT AT MAGUSHENI S PER FORWARD ROUTE.	TH STREET), , PASS MT. FF	IN THE CITY OF DURBAN (KZN) INTO MOORE ROAD, JOINING M4, RERE, UMTATA, PASS ENGCOBO UP TO QUEENSTOWN.RETURN
12.8	2206LS3204KM1	0055764 - 6. DURBAN TO KING WILLIAMSTOWN.		
	BECOMING N2, ENTER KING WI	PROCEED WITH R61, TURN RIGHT AT MAGUSHENI, PA LLIAMS TOWN APPROVED TAXI RANK.		N THE CITY OF DURBAN (KZN) INTO MOORE ROAD, JOINING M4, - UMTATA, BUTTERWORTH, KEI RIVER, TURN RIGHT PASS KOMGA,
	RETURN ROUTE SAME AS PER F	E ORWARD ROUTE.		

		transport Department: Transport Province of KwaZulu-Natal		GAZETTE LGKZNG35-2023-NOV REGION: ALL		
1)	Application Nu	mber: APP0166624	2)	Gazette Number: LGKZNG35-2023-NOV		
3)	Applicant: SD k ID NO. 6712135 Association: So		4)	Applicant Address: PO BOX 61174 BISHOPSGATE 4008		
5)	Existing Licence Holder: NOT APPLICABLE ID NO. NOT APPLICABLE		6)	Existing Licence Holder Address: NOT APPLICABLE		
7)	Type of applica	tion: NEW OPERATING LICENCE	8)	Operating Licence Number: NOTAVAILABLE		
9)	Vehicle Type: N	IINIBUS	10)	1 X 15 (SEATED) + 0 (STANDING)		
11)	Region: DURBA	AN CENTRAL				
12.1	FROM LONG D BECOMING N2	10055768 - DURBAN TO STERKSPRUIT ISTANCE TAXI RANK (NATAL TECHNIKON CORNER SMITH PROCEEDING WITH R61, TURN RIGHT AT MAGUSHENI, P. 9 RETURN USING THE SAME ROUTE.	H STREET) II ASS MT FRE	N THE CITY OF DURBAN (KZN), INTO MOORE ROAD, JOINING M4 RE, UMTATA, PASS ENGCOBO, TURN RIGHT UP TO STERSPRUIT		
12.2	2206LS3202Y710055759 - DURBAN TO LIBODE FROM LONG DISTANCE TAXI RANK (NATAL TECHNICON CORNER SMITH STREET), IN THE CITY OF DURBAN (KZN), INTO MOORE ROAD, JOIN M4 WHICH BECOMES N2, PROCEEDING WITH R61 TO LIBODE. RETURN ROUTE SAME AS PER FORWARD ROUTE.					
12.3	2206LS3203531	0055761 - DURBAN TO TABANKULU.				
	BECOMING N2,	ISTANCE TAXI RANK (NATAL TECHNIKON CORNER SMITH PROCEEDING WITH R61, TURN RIGHT AT MAGUSHENI, F S FORWARD ROUTE.	H STREET), I PASS MT. AL	N THE CITY OF DURBAN (KZN) INTO MOORE ROAD, JOINING M4, YLIFF, TURN LEFT AT PHUTHI PROCEED TO TABANKULU. RETURN		
	PASSING THE E			E ROUTE. RETURN ROUTE DROP OFF PASSENGERS AFTER SS THERE IS AN AGREEMENT WITH THE ASSOCIATION OPERATING		
12.4	FORWARD DUI JOINING M4 WH RANK.			TH STREET) IN THE CITY OF DURBAN (KZN) INTO MOORE ROAD, SHENI, PASS FLAGSTAFF, LUSIKISIKI UP TO PORT ST. JOHNS TAXI		
12.5		0055754 - DURBAN TO LUSIKISIKI.				
	2206L322311 1035/34 - DURBAN TO LOSINISIN. FROM LONG DISTANCE TAXI RANK (NATAL TECHNIKON CORNER SMITH STREET) IN THE CITY OF DURBAN (KZN) INTO MOORE ROAD JOINING M4, WHICH BECOMES N2, THEN PROCEED WITH R61 UP TO LUSIKISIKI TAXI RANK. RETURN SAME AS PER FORWARD ROUTE. RESTRICTIONS: NO PASSENGERS BE PICKED UP ALONG THE ROUTE ON FORWARD ROUTE. ON RETURN ROUTE NO PASSENGERS BE PICKED UP AFTER CROSSING THE BOARDER OF EASTERN CAPE, PASSENGERS MAY BE ONLY DROPPED OFF.					
12.6	FROM LONG DI	055758 - DURBAN TO FLAGSTAFF STANCE TAXI RANK (NATAL TECHNIKON CORNER SMITH PROCEEDING WITH R61, TURN LEFT AT MAGUSHENI UP	I STREET), II TO FLAGST	N THE CITY OF DURBAN (KZN), INTO MOORE ROAD, JOINING M4, AFF, AND RETURN USING THE SAME ROUTE		
12.7	2206LS32041410055766 - DURBAN TO QUEENSTOWN FROM LONG DISTANCE TAXI RANK (NATAL TECKNIKON, CORNER SMITH STREET). IN THE CITY OF DURBAN (KZN) INTO MOORE ROAD, JOINING M4, BECOMING N2, PROCEEDING WITH R61, TURN RIGHT AT MAGUSHENI, PASS MT. FRERE, UMTATA, PASS ENGCOBO UP TO QUEENSTOWN.RETURN ROUTESAME AS PER FORWARD ROUTE.					
12.8	2206LS3204KM	2206LS3204KM10055764 - 6. DURBAN TO KING WILLIAMSTOWN.				
	BECOMING N2, ENTER KING W	PROCEED WITH R61, TURN RIGHT AT MAGUSHENI, PASS ILLIAMS TOWN APPROVED TAXI RANK.		I THE CITY OF DURBAN (KZN) INTO MOORE ROAD, JOINING M4, . UMTATA, BUTTERWORTH, KEI RIVER, TURN RIGHT PASS KOMGA,		
	RETURN ROUT	E FORWARD ROUTE.				

2		transport Department:		GAZETTE
4		Transport Province of KwaZulu-Natal		REGION: ALL
1)	Application Nur	nber: APP0166627	2)	Gazette Number: LGKZNG35-2023-NOV
3)	Applicant: SD K ID NO. 67121359 Association: SC		4)	Applicant Address: PO BOX 61174 BISHOPSGATE 4008
5)	Existing Licenc ID NO. NOT APP	e Holder: NOT APPLICABLE PLICABLE	6)	Existing Licence Holder Address: NOT APPLICABLE
7)	Type of applicat	tion: NEW OPERATING LICENCE	8)	Operating Licence Number: NOTAVAILABLE
9)	Vehicle Type: M		10)	1 X 15 (SEATED) + 0 (STANDING)
11)	Region: DURBA	N CENTRAL		
12.1	FROM LONG DI BECOMING N2 F	0055768 - DURBAN TO STERKSPRUIT STANCE TAXI RANK (NATAL TECHNIKON CORNER SMI' PROCEEDING WITH R61, TURN RIGHT AT MAGUSHENI, RETURN USING THE SAME ROUTE.	TH STREET) I PASS MT FRE	N THE CITY OF DURBAN (KZN), INTO MOORE ROAD, JOINING M4 ERE, UMTATA, PASS ENGCOBO, TURN RIGHT UP TO STERSPRUIT
12.2	2206LS3202Y710055759 - DURBAN TO LIBODE FROM LONG DISTANCE TAXI RANK (NATAL TECHNICON CORNER SMITH STREET), IN THE CITY OF DURBAN (KZN), INTO MOORE ROAD, JOIN M4 WHICH BECOMES N2, PROCEEDING WITH R61 TO LIBODE. RETURN ROUTE SAME AS PER FORWARD ROUTE.			
12.3	2206LS32035310	0055761 - DURBAN TO TABANKULU.		
	BECOMING N2,			IN THE CITY OF DURBAN (KZN) INTO MOORE ROAD, JOINING M4, YLIFF, TURN LEFT AT PHUTHI PROCEED TO TABANKULU. RETURN
	PASSING THE E			IE ROUTE. RETURN ROUTE DROP OFF PASSENGERS AFTER SS THERE IS AN AGREEMENT WITH THE ASSOCIATION OPERATING
12.4	FORWARD DUF JOINING M4 WH RANK.	ICH BECOMES N2, THEN PROCEED WITH R61, TURN L		ITH STREET) IN THE CITY OF DURBAN (KZN) INTO MOORE ROAD, ISHENI, PASS FLAGSTAFF, LUSIKISIKI UP TO PORT ST. JOHNS TAXI
		SAME AS PER FORWARD ROUTE.		
12.5	FROM LONG DIS WHICH BECOME RESTRICTIONS	ES N2, THEN PROCEED WITH R61 UP TO LUSIKISIKI TA NO PASSENGERS BE PICKED UP ALONG THE ROUTE	XI RANK. RET	N THE CITY OF DURBAN (KZN) INTO MOORE ROAD JOINING M4, TURN SAME AS PER FORWARD ROUTE. 20 ROUTE. DER OF EASTERN CAPE, PASSENGERS MAY BE ONLY DROPPED
12.6	FROM LONG DIS	055758 - DURBAN TO FLAGSTAFF STANCE TAXI RANK (NATAL TECHNIKON CORNER SMIT PROCEEDING WITH R61, TURN LEFT AT MAGUSHENI U	TH STREET), I IP TO FLAGST	N THE CITY OF DURBAN (KZN), INTO MOORE ROAD, JOINING M4, IAFF, AND RETURN USING THE SAME ROUTE
12.7	FROM LONG DIS BECOMING N2,	0055766 - DURBAN TO QUEENSTOWN STANCE TAXI RANK (NATAL TECKNIKON, CORNER SMI' PROCEEDING WITH RG1, TURN RIGHT AT MAGUSHENI, S PER FORWARD ROUTE.	TH STREET), PASS MT. FF	IN THE CITY OF DURBAN (KZN) INTO MOORE ROAD, JOINING M4, RERE, UMTATA, PASS ENGCOBO UP TO QUEENSTOWN.RETURN
12.8	2206LS3204KM1	0055764 - 6. DURBAN TO KING WILLIAMSTOWN.		
	BECOMING N2, ENTER KING WI	PROCEED WITH R61, TURN RIGHT AT MAGUSHENI, PA LLIAMS TOWN APPROVED TAXI RANK.		N THE CITY OF DURBAN (KZN) INTO MOORE ROAD, JOINING M4, UMTATA, BUTTERWORTH, KEI RIVER, TURN RIGHT PASS KOMGA,
	RETURN ROUTE SAME AS PER F	E ORWARD ROUTE.		

		transport Department: Transport Province of KwaZulu-Natal		GAZETTE LGKZNG35-2023-NOV REGION: ALL		
1)	Application Nu	mber: APP0166629	2)	Gazette Number: LGKZNG35-2023-NOV		
3)	Applicant: SD F ID NO. 6712135 Association: Se		4)	Applicant Address: PO BOX 61174 BISHOPSGATE 4008		
5)	Existing Licence ID NO. NOT AP	e Holder: NOT APPLICABLE PLICABLE	6)	Existing Licence Holder Address: NOT APPLICABLE		
7)	Type of applica	tion: NEW OPERATING LICENCE	8)	Operating Licence Number: NOTAVAILABLE		
9)	Vehicle Type: N	/INIBUS	10)	1 X 14 (SEATED) + 0 (STANDING)		
11)	Region: DURB	AN CENTRAL				
12.1	FROM LONG D BECOMING N2	10055768 - DURBAN TO STERKSPRUIT ISTANCE TAXI RANK (NATAL TECHNIKON CORNER SMITH PROCEEDING WITH R61, TURR RIGHT AT MAGUSHENI, P D RETURN USING THE SAME ROUTE.	H STREET) II ASS MT FRE	N THE CITY OF DURBAN (KZN), INTO MOORE ROAD, JOINING M4 RE, UMTATA, PASS ENGCOBO, TURN RIGHT UP TO STERSPRUIT		
12.2	2206LS3202Y710055759 - DURBAN TO LIBODE FROM LONG DISTANCE TAXI RANK (NATAL TECHNICON CORNER SMITH STREET), IN THE CITY OF DURBAN (KZN), INTO MOORE ROAD, JOIN M4 WHICH BECOMES N2, PROCEEDING WITH R61 TO LIBODE. RETURN ROUTE SAME AS PER FORWARD ROUTE.					
12.3	2206LS3203531	0055761 - DURBAN TO TABANKULU.				
	BECOMING N2,			N THE CITY OF DURBAN (KZN) INTO MOORE ROAD, JOINING M4, YLIFF, TURN LEFT AT PHUTHI PROCEED TO TABANKULU. RETURN		
	PASSING THE E			E ROUTE. RETURN ROUTE DROP OFF PASSENGERS AFTER SS THERE IS AN AGREEMENT WITH THE ASSOCIATION OPERATING		
12.4	FORWARD DU JOINING M4 WH RANK.			TH STREET) IN THE CITY OF DURBAN (KZN) INTO MOORE ROAD, SHENI, PASS FLAGSTAFF, LUSIKISIKI UP TO PORT ST. JOHNS TAXI		
12.5	2206LS3203IY1	0055754 - DURBAN TO LUSIKISIKI.				
	WHICH BECOM RESTRICTIONS	FROM LONG DISTANCE TAXI RANK (NATAL TECHNIKON CORNER SMITH STREET) IN THE CITY OF DURBAN (KZN) INTO MOORE ROAD JOINING M4, WHICH BECOMES N2, THEN PROCEED WITH R61 UP TO LUSIKISIKI TAXI RANK. RETURN SAME AS PER FORWARD ROUTE. RESTRICTIONS: NO PASSENGERS BE PICKED UP ALONG THE ROUTE ON FORWARD ROUTE. ON RETURN ROUTE NO PASSENGERS BE PICKED UP AFTER CROSSING THE BOARDER OF EASTERN CAPE, PASSENGERS MAY BE ONLY DROPPED				
12.6	FROM LONG DI	0055758 - DURBAN TO FLAGSTAFF STANCE TAXI RANK (NATAL TECHNIKON CORNER SMITH PROCEEDING WITH R61, TURN LEFT AT MAGUSHENI UP		N THE CITY OF DURBAN (KZN), INTO MOORE ROAD, JOINING M4, AFF, AND RETURN USING THE SAME ROUTE		
12.7	2206LS32041410055766 - DURBAN TO QUEENSTOWN FROM LONG DISTANCE TAXI RANK (NATAL TECKNIKON, CORNER SMITH STREET). IN THE CITY OF DURBAN (KZN) INTO MOORE ROAD, JOINING M4, BECOMING N2, PROCEEDING WITH R61, TURN RIGHT AT MAGUSHENI, PASS MT. FRERE, UMTATA, PASS ENGCOBO UP TO QUEENSTOWN.RETURN ROUTESAME AS PER FORWARD ROUTE.					
12.8	2206LS3204KM	10055764 - 6. DURBAN TO KING WILLIAMSTOWN.				
	BECOMING N2,			I THE CITY OF DURBAN (KZN) INTO MOORE ROAD, JOINING M4, . UMTATA, BUTTERWORTH, KEI RIVER, TURN RIGHT PASS KOMGA,		
	RETURN ROUT SAME AS PER I	E FORWARD ROUTE.				

	transport Department: Transport Province of KwaZulu-Natal		GAZETTE LGKZNG35-2023-NOV REGION: ALL	
1)	Application Number: APP0166470	2)	Gazette Number: LGKZNG35-2023-NOV	
3)	Applicant: SS SIBIYA ID NO. 9203135718089 Association: SONKE LONG DISTANCE TAXI ASSOCIATION	4)	Applicant Address: 1020 KHABAZELA VILLAGE AVOCA DURBAN 4051	
5)	Existing Licence Holder: NOT APPLICABLE ID NO. NOT APPLICABLE	6)	Existing Licence Holder Address: NOT APPLICABLE	
7)	Type of application: NEW OPERATING LICENCE	8)	Operating Licence Number: NOTAVAILABLE	
9)	Vehicle Type: MINIBUS	10)	1 X 15 (SEATED) + 0 (STANDING)	
11)	Region: DURBAN CENTRAL		-	
, 12.1	21004R3202M910055768 - DURBAN TO STERKSPRUIT FROM LONG DISTANCE TAXI RANK (NATAL TECHNIKON CORNER SMITH BECOMING N2 PROCEEDING WITH R61, TURN RIGHT AT MAGUSHENI, P TAXI RANK AND RETURN USING THE SAME ROUTE.			
12.2	2206LS3202Y710055759 - DURBAN TO LIBODE FROM LONG DISTANCE TAXI RANK (NATAL TECHNICON CORNER SMITH STREET), IN THE CITY OF DURBAN (KZN), INTO MOORE ROAD, JOIN M4 WHICH BECOMES N2, PROCEEDING WITH R61 TO LIBODE. RETURN ROUTE SAME AS PER FORWARD ROUTE.			
12.3	2206LS32035310055761 - DURBAN TO TABANKULU.			
	FROM LONG DISTANCE TAXI RANK (NATAL TECHNIKON CORNER SMITH BECOMING N2, PROCEEDING WITH R61, TURN RIGHT AT MAGUSHENI, F ROUTE SAME AS FORWARD ROUTE. RESTRICTIONS:ON FORWARD ROUTE NO PASSENGERS BE CONVEYED PASSING THE EASTERN CAPE BOARDER, BUT NO PICK UP OF PASSENG IN THE AREA (NLTTA SECTION 88).	PASS MT. ÁL D ALONG TH	YLIFF, TURN LEFT AT PHÙTHI PROCEED TO TABANKULU. RETURN	
12.4	2206LS3203GK10055756 - DURBAN TO PORT ST. JOHNS. FORWARD DURBAN LONG DISTANCE TAXI RANK (NATAL TECKNIKON C JOINING M4 WHICH BECOMES N2, THEN PROCEED WITH R61, TURN LEF RANK. RETURN ROUTE SAME AS PER FORWARD ROUTE.	CORNER SM FT AT MAGL	ITH STREET) IN THE CITY OF DURBAN (KZN) INTO MOORE ROAD, ISHENI, PASS FLAGSTAFF, LUSIKISIKI UP TO PORT ST. JOHNS TAXI	
12.5	RETORN ROOTE SAME AS PER FORWARD ROOTE. 2206LS3203IY10055754 - DURBAN TO LUSIKISIKI. FROM LONG DISTANCE TAXI RANK (NATAL TECHNIKON CORNER SMITH STREET) IN THE CITY OF DURBAN (KZN) INTO MOORE ROAD JOINING M4, WHICH BECOMES N2, THEN PROCEED WITH R61 UP TO LUSIKISIKI TAXI RANK. RETURN SAME AS PER FORWARD ROUTE. RESTRICTIONS: NO PASSENGERS BE PICKED UP ALONG THE ROUTE ON FORWARD ROUTE. ON RETURN ROUTE NO PASSENGERS BE PICKED UP AFTER CROSSING THE BOARDER OF EASTERN CAPE, PASSENGERS MAY BE ONLY DROPPED OFF.			
12.6	2206LS3203JI10055758 - DURBAN TO FLAGSTAFF FROM LONG DISTANCE TAXI RANK (NATAL TECHNIKON CORNER SMITH BECOMING N2, PROCEEDING WITH R61, TURN LEFT AT MAGUSHENI UP			
12.7	2206LS32041410055766 - DURBAN TO QUEENSTOWN FROM LONG DISTANCE TAXI RANK (NATAL TECKNIKON, CORNER SMITH BECOMING N2, PROCEEDING WITH R61, TURN RIGHT AT MAGUSHENI, F ROUTESAME AS PER FORWARD ROUTE.	H STREET), PASS MT. FF	IN THE CITY OF DURBAN (KZN) INTO MOORE ROAD, JOINING M4, RERE, UMTATA, PASS ENGCOBO UP TO QUEENSTOWN.RETURN	
12.8	2206LS3204KM10055764 - 6. DURBAN TO KING WILLIAMSTOWN.			
	FROM LONG DISTANCE TAXI RANK (NATAL TECHNIKON CORNER SMITH BECOMING N2, PROCEED WITH R61, TURN RIGHT AT MAGUSHENI, PASS ENTER KING WILLIAMS TOWN APPROVED TAXI RANK.			
	RETURN ROUTE SAME AS PER FORWARD ROUTE.			

	Dep Tra	ansport partment: nsport wince of KwaZulu-Natal		GAZETTE LGKZNG35-2023-NOV REGION: ALL
1)	Application Number:	APP0166493	2)	Gazette Number: LGKZNG35-2023-NOV
3)	Applicant: DO MTSH/ ID NO. 691125565008 Association: SONKE		4)	Applicant Address: NO 7 DUNN PLACE MONTCLAIR 4001
5)	Existing Licence Hold ID NO. NOT APPLICA	Jer: NOT APPLICABLE BLE	6)	Existing Licence Holder Address: NOT APPLICABLE
7)	Type of application: N	NEW OPERATING LICENCE	8)	Operating Licence Number: NOTAVAILABLE
9)	Vehicle Type: MINIBU	IS	10)	1 X 15 (SEATED) + 0 (STANDING)
11)	Region: DURBAN CEI	NTRAL		
12.1	FROM LONG DISTANCE BECOMING N2 PROCE	58 - DURBAN TO STERKSPRUIT E TAXI RANK (NATAL TECHNIKON CORNER SMITH S' IEDING WITH R61, TURN RIGHT AT MAGUSHENI, PASS RN USING THE SAME ROUTE.	FREET) I S MT FRE	N THE CITY OF DURBAN (KZN), INTO MOORE ROAD, JOINING M4 RE, UMTATA, PASS ENGCOBO, TURN RIGHT UP TO STERSPRUIT
12.2	2206LS3202Y710055759 - DURBAN TO LIBODE FROM LONG DISTANCE TAXI RANK (NATAL TECHNICON CORNER SMITH STREET), IN THE CITY OF DURBAN (KZN), INTO MOORE ROAD, JOIN M4 WHICH BECOMES N2, PROCEEDING WITH R61 TO LIBODE. RETURN ROUTE SAME AS PER FORWARD ROUTE.			
12.3	2206LS3203531005576	1 - DURBAN TO TABANKULU.		
		EEDING WITH R61, TURN RIGHT AT MAGUSHENI, PAS		N THE CITY OF DURBAN (KZN) INTO MOORE ROAD, JOINING M4, YLIFF, TURN LEFT AT PHUTHI PROCEED TO TABANKULU. RETURN
		RN CAPE BOARDER, BUT NO PICK UP OF PASSENGER		E ROUTE. RETURN ROUTE DROP OFF PASSENGERS AFTER SS THERE IS AN AGREEMENT WITH THE ASSOCIATION OPERATING
12.4	FORWARD DURBAN L JOINING M4 WHICH BE RANK.	56 - DURBAN TO PORT ST. JOHNS. ONG DISTANCE TAXI RANK (NATAL TECKNIKON COR COMES N2, THEN PROCEED WITH R61, TURN LEFT # E AS PER FORWARD ROUTE.	NER SM T MAGU	TH STREET) IN THE CITY OF DURBAN (KZN) INTO MOORE ROAD, SHENI, PASS FLAGSTAFF, LUSIKISIKI UP TO PORT ST. JOHNS TAXI
12.5				
	2206LS3203IY10055754 - DURBAN TO LUSIKISIKI. FROM LONG DISTANCE TAXI RANK (NATAL TECHNIKON CORNER SMITH STREET) IN THE CITY OF DURBAN (KZN) INTO MOORE ROAD JOINING M4, WHICH BECOMES N2, THEN PROCEED WITH R61 UP TO LUSIKISIKI TAXI RANK. RETURN SAME AS PER FORWARD ROUTE. RESTRICTIONS: NO PASSENGERS BE PICKED UP ALONG THE ROUTE ON FORWARD ROUTE. ON RETURN ROUTE NO PASSENGERS BE PICKED UP AFTER CROSSING THE BOARDER OF EASTERN CAPE, PASSENGERS MAY BE ONLY DROPPED OFF.			
12.6	FROM LONG DISTANC	3 - DURBAN TO FLAGSTAFF E TAXI RANK (NATAL TECHNIKON CORNER SMITH ST EEDING WITH R61, TURN LEFT AT MAGUSHENI UP TO	REET), I FLAGS1	N THE CITY OF DURBAN (KZN), INTO MOORE ROAD, JOINING M4, AFF, AND RETURN USING THE SAME ROUTE
12.7	2206LS32041410055766 - DURBAN TO QUEENSTOWN FROM LONG DISTANCE TAXI RANK (NATAL TECKNIKON, CORNER SMITH STREET). IN THE CITY OF DURBAN (KZN) INTO MOORE ROAD, JOINING M4, BECOMING N2, PROCEEDING WITH R61, TURN RIGHT AT MAGUSHENI, PASS MT. FRERE, UMTATA, PASS ENGCOBO UP TO QUEENSTOWN.RETURN ROUTESAME AS PER FORWARD ROUTE.			
12.8	2206LS3204KM100557	64 - 6. DURBAN TO KING WILLIAMSTOWN.		
	BECOMING N2, PROCI			I THE CITY OF DURBAN (KZN) INTO MOORE ROAD, JOINING M4, . UMTATA, BUTTERWORTH, KEI RIVER, TURN RIGHT PASS KOMGA,
	RETURN ROUTE SAME AS PER FORWA	RD ROUTE.		

		transport Department:		GAZETTE LGKZNG35-2023-NOV
4		Transport Province of KwaZulu-Natal		REGION: ALL
1)	Application Nur	nber: APP0166500	2)	Gazette Number: LGKZNG35-2023-NOV
3)	Applicant: DO M ID NO. 69112556 Association: SC		4)	Applicant Address: NO 7 DUNN PLACE MONTCLAIR 4001
5)	Existing Licenc ID NO. NOT APP	e Holder: NOT APPLICABLE PLICABLE	6)	Existing Licence Holder Address: NOT APPLICABLE
7)	Type of applicat	tion: NEW OPERATING LICENCE	8)	Operating Licence Number: NOTAVAILABLE
9)	Vehicle Type: M		10)	1 X 15 (SEATED) + 0 (STANDING)
11)	Region: DURBA	N CENTRAL		
12.1	FROM LONG DI BECOMING N2 F	0055768 - DURBAN TO STERKSPRUIT STANCE TAXI RANK (NATAL TECHNIKON CORNER SM 'ROCEEDING WITH R61, TURN RIGHT AT MAGUSHENI, RETURN USING THE SAME ROUTE.	ITH STREET) I , PASS MT FRE	N THE CITY OF DURBAN (KZN), INTO MOORE ROAD, JOINING M4 ERE, UMTATA, PASS ENGCOBO, TURN RIGHT UP TO STERSPRUIT
12.2	2206LS3202Y710055759 - DURBAN TO LIBODE FROM LONG DISTANCE TAXI RANK (NATAL TECHNICON CORNER SMITH STREET), IN THE CITY OF DURBAN (KZN), INTO MOORE ROAD, JOIN M4 WHICH BECOMES N2, PROCEEDING WITH R61 TO LIBODE. RETURN ROUTE SAME AS PER FORWARD ROUTE.			
12.3	2206LS32035310	0055761 - DURBAN TO TABANKULU.		
	BECOMING N2,			IN THE CITY OF DURBAN (KZN) INTO MOORE ROAD, JOINING M4, YLIFF, TURN LEFT AT PHUTHI PROCEED TO TABANKULU. RETURN
	PASSING THE E			IE ROUTE. RETURN ROUTE DROP OFF PASSENGERS AFTER SS THERE IS AN AGREEMENT WITH THE ASSOCIATION OPERATING
12.4	FORWARD DUF JOINING M4 WH RANK.	ICH BECOMES N2, THEN PROCEED WITH R61, TURN L		ITH STREET) IN THE CITY OF DURBAN (KZN) INTO MOORE ROAD, ISHENI, PASS FLAGSTAFF, LUSIKISIKI UP TO PORT ST. JOHNS TAXI
		SAME AS PER FORWARD ROUTE.		
12.5	2206LS3203IY10055754 - DURBAN TO LUSIKISIKI. FROM LONG DISTANCE TAXI RANK (NATAL TECHNIKON CORNER SMITH STREET) IN THE CITY OF DURBAN (KZN) INTO MOORE ROAD JOINING M4, WHICH BECOMES N2, THEN PROCEED WITH R61 UP TO LUSIKISIKI TAXI RANK. RETURN SAME AS PER FORWARD ROUTE. RESTRICTIONS: NO PASSENGERS BE PICKED UP ALONG THE ROUTE ON FORWARD ROUTE. ON RETURN ROUTE NO PASSENGERS BE PICKED UP AFTER CROSSING THE BOARDER OF EASTERN CAPE, PASSENGERS MAY BE ONLY DROPPED OFF.			
12.6	FROM LONG DIS	055758 - DURBAN TO FLAGSTAFF STANCE TAXI RANK (NATAL TECHNIKON CORNER SMI PROCEEDING WITH R61, TURN LEFT AT MAGUSHENI (TH STREET), I JP TO FLAGST	N THE CITY OF DURBAN (KZN), INTO MOORE ROAD, JOINING M4, FAFF, AND RETURN USING THE SAME ROUTE
12.7	FROM LONG DIS BECOMING N2,	0055766 - DURBAN TO QUEENSTOWN STANCE TAXI RANK (NATAL TECKNIKON, CORNER SMI PROCEEDING WITH RGI, TURN RIGHT AT MAGUSHENI S PER FORWARD ROUTE.	ITH STREET), I I, PASS MT. FF	IN THE CITY OF DURBAN (KZN) INTO MOORE ROAD, JOINING M4, RERE, UMTATA, PASS ENGCOBO UP TO QUEENSTOWN.RETURN
12.8	2206LS3204KM1	0055764 - 6. DURBAN TO KING WILLIAMSTOWN.		
	BECOMING N2, ENTER KING WI	PROCEED WITH R61, TURN RIGHT AT MAGUSHENI, PA LLIAMS TOWN APPROVED TAXI RANK.		N THE CITY OF DURBAN (KZN) INTO MOORE ROAD, JOINING M4, UMTATA, BUTTERWORTH, KEI RIVER, TURN RIGHT PASS KOMGA,
	RETURN ROUTE SAME AS PER F	E ORWARD ROUTE.		

		transport Department:		GAZETTE
2		Transport		LGKZNG35-2023-NOV
	ALLE SUIT	Province of KwaZulu-Natal		REGION: ALL
1)	Application Nur	nber: APP0166481	2)	Gazette Number: LGKZNG35-2023-NOV
3)	Applicant: MF K ID NO. 81012155 Association: SC		4)	Applicant Address: WARD 26, L14 CLARIDGECOURT SMITH STREET DURBAN 4001
5)	Existing Licence ID NO. NOT APP	e Holder: NOT APPLICABLE PLICABLE	6)	Existing Licence Holder Address: NOT APPLICABLE
7)	Type of applicat	ion: NEW OPERATING LICENCE	8)	Operating Licence Number: NOTAVAILABLE
9)	Vehicle Type: M	INIBUS	10)	1 X 15 (SEATED) + 0 (STANDING)
11)	Region: DURBA	N CENTRAL		
12.1	FROM LONG DI BECOMING N2 F	0055768 - DURBAN TO STERKSPRUIT STANCE TAXI RANK (NATAL TECHNIKON CORNER SMI ROCEEDING WITH R61, TURN RIGHT AT MAGUSHENI, RETURN USING THE SAME ROUTE.	ITH STREET) I PASS MT FRE	N THE CITY OF DURBAN (KZN), INTO MOORE ROAD, JOINING M4 ERE, UMTATA, PASS ENGCOBO, TURN RIGHT UP TO STERSPRUIT
12.2	2206LS3202Y710055759 - DURBAN TO LIBODE FROM LONG DISTANCE TAXI RANK (NATAL TECHNICON CORNER SMITH STREET), IN THE CITY OF DURBAN (KZN), INTO MOORE ROAD, JOIN M4 WHICH BECOMES N2, PROCEEDING WITH R61 TO LIBODE. RETURN ROUTE SAME AS PER FORWARD ROUTE.			
12.3	2206LS32035310	055761 - DURBAN TO TABANKULU.		
	BECOMING N2,	STANCE TAXI RANK (NATAL TECHNIKON CORNER SM PROCEEDING WITH R61, TURN RIGHT AT MAGUSHENI S FORWARD ROUTE.	ITH STREET), I I, PASS MT. AL	N THE CITY OF DURBAN (KZN) INTO MOORE ROAD, JOINING M4, YLIFF, TURN LEFT AT PHUTHI PROCEED TO TABANKULU. RETURN
	PASSING THE E			E ROUTE, RETURN ROUTE DROP OFF PASSENGERS AFTER SS THERE IS AN AGREEMENT WITH THE ASSOCIATION OPERATING
12.4	FORWARD DUF JOINING M4 WH RANK.			TH STREET) IN THE CITY OF DURBAN (KZN) INTO MOORE ROAD, SHENI, PASS FLAGSTAFF, LUSIKISIKI UP TO PORT ST. JOHNS TAXI
12.5				
12.0	2206LS3203IY10055754 - DURBAN TO LUSIKISIKI. FROM LONG DISTANCE TAXI RANK (NATAL TECHNIKON CORNER SMITH STREET) IN THE CITY OF DURBAN (KZN) INTO MOORE ROAD JOINING M4, WHICH BECOMES N2, THEN PROCEED WITH R61 UP TO LUSIKISIKI TAXI RANK. RETURN SAME AS PER FORWARD ROUTE. RESTRICTIONS: NO PASSENGERS BE PICKED UP ALONG THE ROUTE ON FORWARD ROUTE. ON RETURN ROUTE NO PASSENGERS BE PICKED UP AFTER CROSSING THE BOARDER OF EASTERN CAPE, PASSENGERS MAY BE ONLY DROPPED OFF.			
12.6	FROM LONG DIS	055758 - DURBAN TO FLAGSTAFF STANCE TAXI RANK (NATAL TECHNIKON CORNER SMI PROCEEDING WITH R61, TURN LEFT AT MAGUSHENI (N THE CITY OF DURBAN (KZN), INTO MOORE ROAD, JOINING M4, AFF, AND RETURN USING THE SAME ROUTE
12.7	FROM LONG DIS BECOMING N2,	1055766 - DURBAN TO QUEENSTOWN STANCE TAXI RANK (NATAL TECKNIKON, CORNER SMI PROCEEDING WITH R61, TURN RIGHT AT MAGUSHENI 3 PER FORWARD ROUTE.	ITH STREET), I I, PASS MT. FR	N THE CITY OF DURBAN (KZN) INTO MOORE ROAD, JOINING M4, IERE, UMTATA, PASS ENGCOBO UP TO QUEENSTOWN.RETURN
12.8	2206LS3204KM1	0055764 - 6. DURBAN TO KING WILLIAMSTOWN.		
	BECOMING N2, ENTER KING WI	PROCEED WITH R61, TURN RIGHT AT MAGUSHENI, PA LLIAMS TOWN APPROVED TAXI RANK.		I THE CITY OF DURBAN (KZN) INTO MOORE ROAD, JOINING M4, . UMTATA, BUTTERWORTH, KEI RIVER, TURN RIGHT PASS KOMGA,
	RETURN ROUTE SAME AS PER F	: ORWARD ROUTE.		

		transport Department: Transport		GAZETTE LGKZNG35-2023-NOV	
	AND AND A SAUK	Province of KwaZulu-Natal		REGION: ALL	
1)	Application Nur	nber: APP0166442	2)	Gazette Number: LGKZNG35-2023-NOV	
3)	Applicant: S DL ID NO. 5307225 Association: SC		4)	Applicant Address: 250 AVOCA HILLS DRIVE DURBAN 4000	
5)	Existing Licenc ID NO. NOT APP	e Holder: NOT APPLICABLE PLICABLE	6)	Existing Licence Holder Address: NOT APPLICABLE	
7)	Type of applicat	tion: NEW OPERATING LICENCE	8)	Operating Licence Number: NOTAVAILABLE	
9)	Vehicle Type: M	IINIBUS	10)	1 X 15 (SEATED) + 0 (STANDING)	
11)) Region: DURBAN CENTRAL				
12.1	21004R3202M910055768 - DURBAN TO STERKSPRUIT FROM LONG DISTANCE TAXI RANK (NATAL TECHNIKON CORNER SMITH STREET) IN THE CITY OF DURBAN (KZN), INTO MOORE ROAD, JOINING M4 BECOMING N2 PROCEEDING WITH R61, TURN RIGHT AT MAGUSHENI, PASS MT FRERE, UMTATA, PASS ENGCOBO, TURN RIGHT UP TO STERSPRUIT TAXI RANK AND RETURN USING THE SAME ROUTE.				
12.2	2206LS3202Y710055759 - DURBAN TO LIBODE FROM LONG DISTANCE TAXI RANK (NATAL TECHNICON CORNER SMITH STREET), IN THE CITY OF DURBAN (KZN), INTO MOORE ROAD, JOIN M4 WHICH BECOMES N2, PROCEEDING WITH R61 TO LIBODE. RETURN ROUTE SAME AS PER FORWARD ROUTE.				
12.3	2206LS32035310	0055761 - DURBAN TO TABANKULU.			
	BECOMING N2, ROUTE SAME A	PROCEEDING WITH R61, TURN RIGHT AT MAGUSHENI, S FORWARD ROUTE.	PASS MT. ÁL	IN THE CITY OF DURBAN (KZN) INTO MOORE ROAD, JOINING M4, YLIFF, TURN LEFT AT PHUTHI PROCEED TO TABANKULU. RETURN	
	PASSING THE E			HE ROUTE. RETURN ROUTE DROP OFF PASSENGERS AFTER SS THERE IS AN AGREEMENT WITH THE ASSOCIATION OPERATING	
12.4	FORWARD DUF JOINING M4 WH RANK.	ICH BECOMES N2, THEN PROCEED WITH R61, TURN LE		ITH STREET) IN THE CITY OF DURBAN (KZN) INTO MOORE ROAD, ISHENI, PASS FLAGSTAFF, LUSIKISIKI UP TO PORT ST. JOHNS TAXI	
12.5		E SAME AS PER FORWARD ROUTE.			
12.5	2206LS3203IY10055754 - DURBAN TO LUSIKISIKI. FROM LONG DISTANCE TAXI RANK (NATAL TECHNIKON CORNER SMITH STREET) IN THE CITY OF DURBAN (KZN) INTO MOORE ROAD JOINING M4, WHICH BECOMES N2, THEN PROCEED WITH R61 UP TO LUSIKISIKI TAXI RANK. RETURN SAME AS PER FORWARD ROUTE. RESTRICTIONS: NO PASSENGERS BE PICKED UP ALONG THE ROUTE ON FORWARD ROUTE. ON RETURN ROUTE NO PASSENGERS BE PICKED UP AFTER CROSSING THE BOARDER OF EASTERN CAPE, PASSENGERS MAY BE ONLY DROPPED OFF.				
12.6	FROM LONG DIS	055758 - DURBAN TO FLAGSTAFF STANCE TAXI RANK (NATAL TECHNIKON CORNER SMITI PROCEEDING WITH R61, TURN LEFT AT MAGUSHENI UF		N THE CITY OF DURBAN (KZN), INTO MOORE ROAD, JOINING M4, TAFF, AND RETURN USING THE SAME ROUTE	
12.7	FROM LONG DIS BECOMING N2,	0055766 - DURBAN TO QUEENSTOWN STANCE TAXI RANK (NATAL TECKNIKON, CORNER SMIT PROCEEDING WITH R61, TURN RIGHT AT MAGUSHENI, S PER FORWARD ROUTE.	H STREET), PASS MT. FF	IN THE CITY OF DURBAN (KZN) INTO MOORE ROAD, JOINING M4, RERE, UMTATA, PASS ENGCOBO UP TO QUEENSTOWN.RETURN	
12.8	2206LS3204KM1	0055764 - 6. DURBAN TO KING WILLIAMSTOWN.			
	BECOMING N2, ENTER KING WI	PROCEED WITH R61, TURN RIGHT AT MAGUSHENI, PAS LLIAMS TOWN APPROVED TAXI RANK.		N THE CITY OF DURBAN (KZN) INTO MOORE ROAD, JOINING M4, F. UMTATA, BUTTERWORTH, KEI RIVER, TURN RIGHT PASS KOMGA,	
	RETURN ROUTE SAME AS PER F	E ORWARD ROUTE.			

		transport Department: Transport Province of KwaZulu-Natal		GAZETTE LGKZNG35-2023-NOV REGION: ALL		
1)	Application Nu	nber: APP0166447	2)	Gazette Number: LGKZNG35-2023-NOV		
3)	Applicant: S DL ID NO. 5307225 Association: SC		4)	Applicant Address: 250 AVOCA HILLS DRIVE DURBAN 4000		
5)	Existing Licence Holder: NOT APPLICABLE ID NO. NOT APPLICABLE		6)	Existing Licence Holder Address: NOT APPLICABLE		
7)	Type of applica	tion: NEW OPERATING LICENCE	8)	Operating Licence Number: NOTAVAILABLE		
9)	Vehicle Type: N	IINIBUS	10)	1 X 15 (SEATED) + 0 (STANDING)		
11)	Region: DURBA	N CENTRAL				
12.1	FROM LONG DI BECOMING N2 I	0055768 - DURBAN TO STERKSPRUIT STANCE TAXI RANK (NATAL TECHNIKON CORNER SMITH PROCEEDING WITH R61, TURR NIGHT AT MAGUSHENI, P. RETURN USING THE SAME ROUTE.	H STREET) II ASS MT FRE	N THE CITY OF DURBAN (KZN), INTO MOORE ROAD, JOINING M4 RE, UMTATA, PASS ENGCOBO, TURN RIGHT UP TO STERSPRUIT		
12.2	2206LS3202Y710055759 - DURBAN TO LIBODE FROM LONG DISTANCE TAXI RANK (NATAL TECHNICON CORNER SMITH STREET), IN THE CITY OF DURBAN (KZN), INTO MOORE ROAD, JOIN M4 WHICH BECOMES N2, PROCEEDING WITH R61 TO LIBODE. RETURN ROUTE SAME AS PER FORWARD ROUTE.					
12.3	2206LS3203531	0055761 - DURBAN TO TABANKULU.				
	BECOMING N2,	STANCE TAXI RANK (NATAL TECHNIKON CORNER SMITH PROCEEDING WITH R61, TURN RIGHT AT MAGUSHENI, F S FORWARD ROUTE.	H STREET), I PASS MT. AL	N THE CITY OF DURBAN (KZN) INTO MOORE ROAD, JOINING M4, YLIFF, TURN LEFT AT PHUTHI PROCEED TO TABANKULU. RETURN		
	PASSING THE E			E ROUTE. RETURN ROUTE DROP OFF PASSENGERS AFTER SS THERE IS AN AGREEMENT WITH THE ASSOCIATION OPERATING		
12.4	FORWARD DUR JOINING M4 WH RANK.			TH STREET) IN THE CITY OF DURBAN (KZN) INTO MOORE ROAD, SHENI, PASS FLAGSTAFF, LUSIKISIKI UP TO PORT ST. JOHNS TAXI		
12.5		0055754 - DURBAN TO LUSIKISIKI.				
	2200L322031 1003754 - DURBAN TO LUSINISIN. FROM LONG DISTANCE TAXI RANK (NATAL TECHNIKON CORNER SMITH STREET) IN THE CITY OF DURBAN (KZN) INTO MOORE ROAD JOINING M4, WHICH BECOMES N2, THEN PROCEED WITH R61 UP TO LUSIKISIKI TAXI RANK. RETURN SAME AS PER FORWARD ROUTE. RESTRICTIONS: NO PASSENGERS BE PICKED UP ALONG THE ROUTE ON FORWARD ROUTE. ON RETURN ROUTE NO PASSENGERS BE PICKED UP AFTER CROSSING THE BOARDER OF EASTERN CAPE, PASSENGERS MAY BE ONLY DROPPED OFF.					
12.6	FROM LONG DI	055758 - DURBAN TO FLAGSTAFF STANCE TAXI RANK (NATAL TECHNIKON CORNER SMITH PROCEEDING WITH R61, TURN LEFT AT MAGUSHENI UP	I STREET), II TO FLAGST	N THE CITY OF DURBAN (KZN), INTO MOORE ROAD, JOINING M4, AFF, AND RETURN USING THE SAME ROUTE		
12.7	2206LS32041410055766 - DURBAN TO QUEENSTOWN FROM LONG DISTANCE TAXI RANK (NATAL TECKNIKON, CORNER SMITH STREET). IN THE CITY OF DURBAN (KZN) INTO MOORE ROAD, JOINING M4, BECOMING N2, PROCEEDING WITH R61, TURN RIGHT AT MAGUSHENI, PASS MT. FRERE, UMTATA, PASS ENGCOBO UP TO QUEENSTOWN.RETURN ROUTESAME AS PER FORWARD ROUTE.					
12.8	2206LS3204KM1	2206LS3204KM10055764 - 6. DURBAN TO KING WILLIAMSTOWN.				
	BECOMING N2, ENTER KING W	PROCEED WITH R61, TURN RIGHT AT MAGUSHENI, PASS LLIAMS TOWN APPROVED TAXI RANK.		I THE CITY OF DURBAN (KZN) INTO MOORE ROAD, JOINING M4, . UMTATA, BUTTERWORTH, KEI RIVER, TURN RIGHT PASS KOMGA,		
	RETURN ROUT	E ORWARD ROUTE.				

		transport Department: Transport Province of KwaZulu-Natal		GAZETTE LGKZNG35-2023-NOV REGION: ALL	
1)	Application Num	iber: APP0166578	2)	Gazette Number: LGKZNG35-2023-NOV	
3)	Applicant: SM N ID NO. 77050755 Association: SO		4)	Applicant Address: 59 ST ANDREWS DURBAN 4001	
5)	Existing Licence ID NO. NOT APP	Holder: NOT APPLICABLE LICABLE	6)	Existing Licence Holder Address: NOT APPLICABLE	
7)	Type of applicati	ion: NEW OPERATING LICENCE	8)	Operating Licence Number: NOTAVAILABLE	
9)	Vehicle Type: MI	INIBUS	10)	1 X 15 (SEATED) + 0 (STANDING)	
11)	Region: DURBAN	N CENTRAL	- 1		
12.1					
12.2	2206LS3202Y710055759 - DURBAN TO LIBODE FROM LONG DISTANCE TAXI RANK (NATAL TECHNICON CORNER SMITH STREET), IN THE CITY OF DURBAN (KZN), INTO MOORE ROAD, JOIN M4 WHICH BECOMES N2, PROCEEDING WITH R61 TO LIBODE. RETURN ROUTE SAME AS PER FORWARD ROUTE.				
12.3	2206LS32035310	055761 - DURBAN TO TABANKULU.			
	BECOMING N2, F ROUTE SAME AS RESTRICTIONS: PASSING THE EA	PROCEEDING WITH R61, TURN RIGHT AT MAGUSHENI, PA SFORWARD ROUTE. ON FORWARD ROUTE NO PASSENGERS BE CONVEYED /	SS MT. ÁI	IN THE CITY OF DURBAN (KZN) INTO MOORE ROAD, JOINING M4, YLIFF, TURN LEFT AT PHUTHI PROCEED TO TABANKULU. RETURN HE ROUTE. RETURN ROUTE DROP OFF PASSENGERS AFTER SS THERE IS AN AGREEMENT WITH THE ASSOCIATION OPERATING	
12.4	2206LS3203GK10 FORWARD DUR JOINING M4 WHI RANK.	1055756 - DURBAN TO PORT ST. JOHNS. BAN LONG DISTANCE TAXI RANK (NATAL TECKNIKON CO	RNER SM AT MAGL	ITH STREET) IN THE CITY OF DURBAN (KZN) INTO MOORE ROAD, ISHENI, PASS FLAGSTAFF, LUSIKISIKI UP TO PORT ST. JOHNS TAXI	
12.5		055754 - DURBAN TO LUSIKISIKI.			
	2206L33203IY10055754 - DURBAN TO LUSIKISIKI. FROM LONG DISTANCE TAXI RANK (NATAL TECHNIKON CORNER SMITH STREET) IN THE CITY OF DURBAN (KZN) INTO MOORE ROAD JOINING M4, WHICH BECOMES N2, THEN PROCEED WITH R61 UP TO LUSIKISIKI TAXI RANK. RETURN SAME AS PER FORWARD ROUTE. RESTRICTIONS: NO PASSENGERS BE PICKED UP ALONG THE ROUTE ON FORWARD ROUTE. ON RETURN ROUTE NO PASSENGERS BE PICKED UP AFTER CROSSING THE BOARDER OF EASTERN CAPE, PASSENGERS MAY BE ONLY DROPPED OFF.				
12.6	FROM LONG DIS	155758 - DURBAN TO FLAGSTAFF TANCE TAXI RANK (NATAL TECHNIKON CORNER SMITH S 'ROCEEDING WITH R61, TURN LEFT AT MAGUSHENI UP T	STREET), I O FLAGS	N THE CITY OF DURBAN (KZN), INTO MOORE ROAD, JOINING M4, IAFF, AND RETURN USING THE SAME ROUTE	
12.7	FROM LONG DIS BECOMING N2, F	2206LS32041410055766 - DURBAN TO QUEENSTOWN FROM LONG DISTANCE TAXI RANK (NATAL TECKNIKON, CORNER SMITH STREET), IN THE CITY OF DURBAN (KZN) INTO MOORE ROAD, JOINING M4, BECOMING N2, PROCEEDING WITH R61, TURN RIGHT AT MAGUSHENI, PASS MT. FRERE, UMTATA, PASS ENGCOBO UP TO QUEENSTOWN.RETURN ROUTESAME AS PER FORWARD ROUTE.			
12.8	2206LS3204KM10	0055764 - 6. DURBAN TO KING WILLIAMSTOWN.			
	BECOMING N2, F ENTER KING WIL	PROCEED WITH R61, TURN RIGHT AT MAGUSHENI, PASS I LIAMS TOWN APPROVED TAXI RANK.		N THE CITY OF DURBAN (KZN) INTO MOORE ROAD, JOINING M4, F. UMTATA, BUTTERWORTH, KEI RIVER, TURN RIGHT PASS KOMGA,	
	RETURN ROUTE SAME AS PER FO	DRWARD ROUTE.			

ð		transport		GAZETTE
Z		Transport Province of KwaZulu-Natal		REGION: ALL
1)	Application Nur	nber: APP0166579	2)	Gazette Number: LGKZNG35-2023-NOV
3)	Applicant: SM N	IENE	4)	Applicant Address:
	ID NO. 77050758 Association: SC	583085 INKE LONG DISTANCE TAXI ASSOCIATION	ŗ	59 ST ANDREWS DURBAN 4001
5)	Existing Licence ID NO. NOT APP	e Holder: NOT APPLICABLE PLICABLE	6)	Existing Licence Holder Address: NOT APPLICABLE
7)	Type of applicat	tion: NEW OPERATING LICENCE	8)	Operating Licence Number: NOTAVAILABLE
9)	Vehicle Type: M	INIBUS	10)	1 X 15 (SEATED) + 0 (STANDING)
11)				
12.1	I 21004R3202M910055768 - DURBAN TO STERKSPRUIT FROM LONG DISTANCE TAXI RANK (NATAL TECHNIKON CORNER SMITH STREET) IN THE CITY OF DURBAN (KZN), INTO MOORE ROAD, JOINING M4 BECOMING N2 PROCEEDING WITH R61, TURN RIGHT AT MAGUSHENI, PASS MT FRERE, UMTATA, PASS ENGCOBO, TURN RIGHT UP TO STERSPRUIT TAXI RANK AND RETURN USING THE SAME ROUTE.			
12.2	2206LS3202Y710055759 - DURBAN TO LIBODE FROM LONG DISTANCE TAXI RANK (NATAL TECHNICON CORNER SMITH STREET), IN THE CITY OF DURBAN (KZN), INTO MOORE ROAD, JOIN M4 WHICH BECOMES N2, PROCEEDING WITH R61 TO LIBODE. RETURN ROUTE SAME AS PER FORWARD ROUTE.			
12.3	2206LS32035310	0055761 - DURBAN TO TABANKULU.		
	BECOMING N2,			N THE CITY OF DURBAN (KZN) INTO MOORE ROAD, JOINING M4, YLIFF, TURN LEFT AT PHUTHI PROCEED TO TABANKULU. RETURN
	PASSING THE E			E ROUTE. RETURN ROUTE DROP OFF PASSENGERS AFTER SS THERE IS AN AGREEMENT WITH THE ASSOCIATION OPERATING
12.4	FORWARD DUF JOINING M4 WH RANK.	ICH BECOMES N2, THEN PROCEED WITH R61, TURN LE		TH STREET) IN THE CITY OF DURBAN (KZN) INTO MOORE ROAD, SHENI, PASS FLAGSTAFF, LUSIKISIKI UP TO PORT ST. JOHNS TAXI
12.5		SAME AS PER FORWARD ROUTE.		
12.0	2206LS3203IY10055754 - DURBAN TO LUSIKISIKI. FROM LONG DISTANCE TAXI RANK (NATAL TECHNIKON CORNER SMITH STREET) IN THE CITY OF DURBAN (KZN) INTO MOORE ROAD JOINING M4, WHICH BECOMES N2, THEN PROCEED WITH R61 UP TO LUSIKISIKI TAXI RANK. RETURN SAME AS PER FORWARD ROUTE. RESTRICTIONS: NO PASSENGERS BE PICKED UP ALONG THE ROUTE ON FORWARD ROUTE. ON RETURN ROUTE NO PASSENGERS BE PICKED UP AFTER CROSSING THE BOARDER OF EASTERN CAPE, PASSENGERS MAY BE ONLY DROPPED OFF.			
12.6	FROM LONG DIS	055758 - DURBAN TO FLAGSTAFF STANCE TAXI RANK (NATAL TECHNIKON CORNER SMITI PROCEEDING WITH R61, TURN LEFT AT MAGUSHENI UI		N THE CITY OF DURBAN (KZN), INTO MOORE ROAD, JOINING M4, AFF, AND RETURN USING THE SAME ROUTE
12.7	FROM LONG DIS BECOMING N2,			N THE CITY OF DURBAN (KZN) INTO MOORE ROAD, JOINING M4, ERE, UMTATA, PASS ENGCOBO UP TO QUEENSTOWN.RETURN
12.8	2206LS3204KM1	0055764 - 6. DURBAN TO KING WILLIAMSTOWN.		
	BECOMING N2, ENTER KING WI	PROCEED WITH R61, TURN RIGHT AT MAGUSHENI, PAS LLIAMS TOWN APPROVED TAXI RANK.		I THE CITY OF DURBAN (KZN) INTO MOORE ROAD, JOINING M4, . UMTATA, BUTTERWORTH, KEI RIVER, TURN RIGHT PASS KOMGA,
	RETURN ROUTE SAME AS PER F	ORWARD ROUTE.		

		transport Department:		GAZETTE LGKZNG35-2023-NOV
4		Transport Province of KwaZulu-Natal		REGION: ALL
1)	Application Nur	nber: APP0166583	2)	Gazette Number: LGKZNG35-2023-NOV
3)	Applicant: MJ M ID NO. 6612215 Association: SC		4)	Applicant Address: NO 54 KEMP PLACE QUEENSBURG 4093
5)	Existing Licenc ID NO. NOT APP	e Holder: NOT APPLICABLE PLICABLE	6)	Existing Licence Holder Address: NOT APPLICABLE
7)		tion: NEW OPERATING LICENCE	8)	Operating Licence Number: NOTAVAILABLE
9)	Vehicle Type: M		10)	1 X 15 (SEATED) + 0 (STANDING)
11)	Region: DURBA	N CENTRAL		
12.1	FROM LONG DI BECOMING N2 F	0055768 - DURBAN TO STERKSPRUIT STANCE TAXI RANK (NATAL TECHNIKON CORNER SMI' PROCEEDING WITH R61, TURN RIGHT AT MAGUSHENI, RETURN USING THE SAME ROUTE.	TH STREET) I PASS MT FRE	N THE CITY OF DURBAN (KZN), INTO MOORE ROAD, JOINING M4 ERE, UMTATA, PASS ENGCOBO, TURN RIGHT UP TO STERSPRUIT
12.2	2206LS3202Y710055759 - DURBAN TO LIBODE FROM LONG DISTANCE TAXI RANK (NATAL TECHNICON CORNER SMITH STREET), IN THE CITY OF DURBAN (KZN), INTO MOORE ROAD, JOIN M4 WHICH BECOMES N2, PROCEEDING WITH R61 TO LIBODE. RETURN ROUTE SAME AS PER FORWARD ROUTE.			
12.3	2206LS32035310	0055761 - DURBAN TO TABANKULU.		
	BECOMING N2,			IN THE CITY OF DURBAN (KZN) INTO MOORE ROAD, JOINING M4, YLIFF, TURN LEFT AT PHUTHI PROCEED TO TABANKULU. RETURN
	PASSING THE E			IE ROUTE. RETURN ROUTE DROP OFF PASSENGERS AFTER SS THERE IS AN AGREEMENT WITH THE ASSOCIATION OPERATING
12.4	FORWARD DUF JOINING M4 WH RANK.	ICH BECOMES N2, THEN PROCEED WITH R61, TURN LE		ITH STREET) IN THE CITY OF DURBAN (KZN) INTO MOORE ROAD, ISHENI, PASS FLAGSTAFF, LUSIKISIKI UP TO PORT ST. JOHNS TAXI
		SAME AS PER FORWARD ROUTE.		
12.5	FROM LONG DIS WHICH BECOME RESTRICTIONS	ES N2, THEN PROCEED WITH R61 UP TO LUSIKISIKI TAX NO PASSENGERS BE PICKED UP ALONG THE ROUTE	KI RANK. RÉT ON FORWAR	N THE CITY OF DURBAN (KZN) INTO MOORE ROAD JOINING M4, TURN SAME AS PER FORWARD ROUTE. 20 ROUTE. IDER OF EASTERN CAPE, PASSENGERS MAY BE ONLY DROPPED
12.6	FROM LONG DIS	055758 - DURBAN TO FLAGSTAFF STANCE TAXI RANK (NATAL TECHNIKON CORNER SMIT PROCEEDING WITH R61, TURN LEFT AT MAGUSHENI U	H STREET), I P TO FLAGST	N THE CITY OF DURBAN (KZN), INTO MOORE ROAD, JOINING M4, IAFF, AND RETURN USING THE SAME ROUTE
12.7	FROM LONG DIS BECOMING N2,	0055766 - DURBAN TO QUEENSTOWN STANCE TAXI RANK (NATAL TECKNIKON, CORNER SMI PROCEEDING WITH R61, TURN RIGHT AT MAGUSHENI, 8 PER FORWARD ROUTE.	TH STREET), PASS MT. FF	IN THE CITY OF DURBAN (KZN) INTO MOORE ROAD, JOINING M4, RERE, UMTATA, PASS ENGCOBO UP TO QUEENSTOWN.RETURN
12.8	2206LS3204KM1	0055764 - 6. DURBAN TO KING WILLIAMSTOWN.		
	BECOMING N2, ENTER KING WI	PROCEED WITH R61, TURN RIGHT AT MAGUSHENI, PA LLIAMS TOWN APPROVED TAXI RANK.		N THE CITY OF DURBAN (KZN) INTO MOORE ROAD, JOINING M4, UMTATA, BUTTERWORTH, KEI RIVER, TURN RIGHT PASS KOMGA,
	RETURN ROUTE SAME AS PER F	E ORWARD ROUTE.		

		transport Department: Transport Province of KwaZulu-Natal		GAZETTE LGKZNG35-2023-NOV REGION: ALL
1)	Application Num	nber: APP0165390	2)	Gazette Number: LGKZNG35-2023-NOV
3)	Applicant: MA M ID NO. 74102054 Association: NC	17086	4)	Applicant Address: B1652 SECTION2 MADADENI 2951
5)	Existing Licence ID NO. NOT APP	a Holder: NOT APPLICABLE LICABLE	6)	Existing Licence Holder Address: NOT APPLICABLE
7)	Type of applicat	ion: NEW OPERATING LICENCE	8)	Operating Licence Number: NOTAVAILABLE
9)	Vehicle Type: M	INIBUS	10)	1 X 15 (SEATED) + 0 (STANDING)
11)	Region: AMAJUE	ЗА		
12.1	HOUSE B1552 SI STARIIGAT HURN STRAIGHT TURN HOUSE B 1716 S MADADENI PICK TURN RIGHT TO MADADENI TO P LOCAL STREET C2889 SECTION LEARNER DRIVE LOCAL STREET MADADENI TO P STRAIGHT TURN MADADENI TO P RIGHT ON THE F ROBOT AND TUE AND DRIVE STR AND TURN LEFT	I LEFT ON LOCAL STREET TO HOUSE B1570 SECTION 2 MA iECTION 2 MADADENI TO PICK UP 1 LEARNER, DRIVE STRA UP 1 LEARNER, DRIVE STRAIGHT TURN LEFT TO HOUSE I HOUSE B 2403 SECTION 2 MADADENI TO PICK UP 1 LEARN ICK UP 1 LEARNER DRIVE STRAIGHT ON LOCAL STREET A AND TURN LEFT C SECTION 3 MADADENI, DRIVE STRAIGHT AN STRAIGHT AND TURN RIGHT TO HOUSE C3934 SECTION 3 TO HOUSE C4951 SECTION 3 MADADENI, DRIVE STRAIGHT AN IEK UP 1 LEARNER, DRIVE STRAIGHT AND TURN RIGHT TO I LEFT ON LOCAL STREET TO HOUSE C4934 SECTION 3 TO HOUSE C4951 SECTION 3 MADADENI, DIRN RIGHT TO I LEFT ON LOCAL STREET TO HOUSE K237 SECTION 3 TO I CK UP 1 LEARNER, DRIVE STRAIGHT TURN LEFT ON LOCA C0BOT TO JOIN ALBERT WESSEL ROAD TO NEWCASTLE T RN RIGHT TO IOIN ALLEN STREET, DRIVE STRAIGHT AND F AIGHT AND TURN RIGHT TO SUTHERLANDS STREET AND I TO BIRD STREET AND DRIVE STRAIGHT TURN LEFT TO K RIGHT TO LEARNERS, DRIVE STRAIGHT TURN LEFT TO K ROPPING ZONE AT LENNOXTON PRIMARY SCHOOL AND D	VADENI VIGHT TU 3 2037 SE VER DRIV ND TURN T AND TU D TURN F3 MADADI ER DRIVE HOUSE & HOUSE & HOUSE & HOUSE & HOUSE & AL STREE OWN DRI VASS NEV DRIVE ST IT TO OL VIRKLAND TO DRAPE ROP OFF	CTION 2 MADADENI TO PICK UP 1 LEARNER DRIVE STRAIGHT AND 'E STRAIGHT AND TURN LEFT TO HOUSE B 8204 SECTION 2 LEFT TO JOIN MA3 ROAD DRIVE STRAIGHT AND TURN RIGHT IRN LEFT AND DRIVE STRAIGHT THEN TURN RIGHT TO HOUSE SIGHT TO HOUSE C 2955 SECTION 3 MADADENI TO PICK UP 1 ENI TO PICK UP 1 LEARNER, DRIVE STRAIGHT TURN LEFT ON 'S STRAIGHT AND TURN RIGHT TO HOUSE C3454 SECTION 3 '106 SECTION 3 MADADENI TO PICK UP 1 LEARNER, DRIVE I LEARNER, DRIVE STRAIGHT TO HOUSE K235 SECTION 3 'T TURN RIGHT TO JOIN MAL ROAD AND DRIVE STRAIGHT TURN VE STRAIGHT AND CROSS N11 DRIVE STRAIGHT PASS 2 SETS OF VCASTLE SAPS DRIVE STRAIGHT AND TURN LEFT TO YORK ROAD RAIGHT TURN LEFT TO KIRKLAND STREET AND DRIVE STRAIGHT 'MPIC STREET DRIVE STRAIGHT TO DOPPING ZONE AT S.E S AND DRIVE STRAIGHT AND TURN LEFT TO CORINE AT S.E S AND DRIVE STRAIGHT AND TURN LEFT TO CORINE AT S.E S AND DRIVE STRAIGHT AND TURN LEFT TO CORINE AT S.E S AND DRIVE STRAIGHT AND TURN LEFT TO CORINE AT S.E S AND DRIVE STRAIGHT AND TURN RIGHT TO CORINE TO PORVE

		transport Department: Transport Province of KwaZulu-Natal		GAZETTE LGKZNG35-2023-NOV REGION: ALL
1)	Application Num	iber: APP0165394	2)	Gazette Number: LGKZNG35-2023-NOV
3)	Applicant: NK M ID NO. 66030407 Association: NO	89088	4)	Applicant Address: C4404 SECTION3 MADADENI 2951
5)	Existing Licence ID NO. NOT APP	Holder: NOT APPLICABLE LICABLE	6)	Existing Licence Holder Address: NOT APPLICABLE
7)	Type of applicat	ion: NEW OPERATING LICENCE	8)	Operating Licence Number: NOTAVAILABLE
9)	Vehicle Type: M	INIBUS	10)	1 X 15 (SEATED) + 0 (STANDING)
11)	Region: AMAJUE	3A		
12.1	HOUSE CA404 SI STARIGHT AND STRAIGHT AND SECTION 3 MADL LEARNER, DRIVI TO HOUSE C375 MADADENI PICK STREET AND TU STRAIGHT TO HU STRAIGHT TO AN TURN RIGHT TO AFTERCARE ANI RIGHT TO JOIN A STRAIGHT AND STRAIGHT AND STRAIGHT AND	TURN RIGHT TO HOUSE C3020 SECTION 3 MADADENI TO P ADENI TO PICK UP 1 LEARNER, DRIVE STRAIGHT TURN LE 5 STRAIGHT AND TURN RIGHT TO HOUSE C5801 SECTION 7 SECTION 3 MADADENI TO PICK UP 1 LEARNER DRIVE ST UP 1 LEARNER DRIVE STRAIGHT TO HOUSE C3740 SECTI RN LEFT TO JOIN MA3 ROAD DRIVE STRAIGHT AND TURN DUSE B1391 SECTION 2 MADADENI TO PICK UP 1 LEARNEF ADENI PICK UP 1 LEARNER, DRIVE STRAIGHT AND TURN T TURN LEFT ON LOCAL STREET TO HOUSE B1802 SECTIC IGHT TO JOIN MA1 ROAD AND DRIVE STRAIGHT TURN RIG UD CROSS N11, DRIVE STRAIGHT TAND TURN RIG D DROP OFFA LEARNER, DRIVE STRAIGHT TURN RIG D DROP OFFA LEARNER, DRIVE STRAIGHT TURN LEFT AND DRIVE ST ARBOR PARK, DRIVE STRAIGHT TURN LEFT AND DRIVE S' D ROP OFFA LEARNER, DRIVE BCK STRAIGHT TO MAI ALLEN STREET, DRIVE STRAIGHT AND PASS NEWCASTLE S TURN RIGHT TO SUTHERLANDS STREET AND DRIVE STRAI	DUSE C32 PICK UP 1 FT ON LC 3 MADAD RAIGHT 1 ON 3 MAE RIGHT LC 3, DRIVE 3, DRIVE 3, DRIVE 3, DRIVE 3, DRIVE 1, DTUR 1,	31 SECTION 3, MADADENI TO PICK UP 2 LEARNERS, DRIVE LEARNER, DRIVE STAIGHT AND TURN RIGHT TO HOUSE C3182 CAL STREET TO HOUSE C2606 SECTION 3 MADADENI PICK UP 1 ENI TO PICK UP 1 LEARNER, DRIVE STRAIGHT AND TURN RIGHT 'URN LEFT ON LOCAL STREET TO HOUSE C8901 SECTION 3 MADENI TO PICK UP 1 LEARNER, DRIVE STRAIGHT ON LOCAL SCAL STREET AND TURN LEFT B SECTION 2 MADADENI, DRIVE STRAIGHT TURN LEFT ON LOCAL STEET TO HOUSE B7891 HOUSE B802 SECTION 2 MADADENITO PICK UP 1 LEARNER, ADENI TO JOIN ALBERT WESSELS ROAD TO TOWN, DRIVE IF ROBOT TO JOIN ALBERT WESSELS ROAD TO TOWN, DRIVE I RIGHT DRIVE STRAIGHT AND TURN LEFT ONLOCAL I RIGHT DRIVE STRAIGHT AND

1		transport		GAZETTE		
2		Department:				
		Transport				
	ALCONOME SUCC	Province of KwaZulu-Natal		REGION: ALL		
1)	Application Nur	nber: APP0166074	2)	Gazette Number: LGKZNG35-2023-NOV		
3)	Applicant: NM MID NO. 55020604		4)	Applicant Address: P O BOX 436		
		QUTHU DISTRICT PIONEERS TAXI ASSOC.		NQUTHU		
				3135		
5)	Existing Licenc ID NO. NOT APP	e Holder: NOT APPLICABLE PLICABLE	6)	Existing Licence Holder Address: NOT APPLICABLE		
7)	Type of application	tion: NEW OPERATING LICENCE	8)	Operating Licence Number: LGKZN0203000779		
9)	Vehicle Type: N		10)	1 X 15 (SEATED) + 0 (STANDING)		
11)	Region: UMZIN					
12.1)0050412 - GRACE SUB TO NZIMANDE IUB RANK, INTO AND ALONG P54, INTO R34, RIGI	HT INTO P251 AND F	PROCEED TO NZIMANDE MINE AND RETURN.		
12.2	2207GY2207GY0	0050413 - GRACE SUB TO NZIMANDE SUB RANK, INTO AND ALONG P54, INTO R34, RIGI	HT INTO P251 AND F	ROCEED TO NZIMANDE MINE AND RETURN		
12.3	2207GY2202BQ1	10047668 - NQUTU TO NEWCASTLE				
	NEWCASTLE,IN FORWARD ROU	TO ALLEN STREET AT THE LAST ROBOT TURN L TE IN REVERSE.		ER,INTO R34(P41),INTO R37,LEFT INTO N11 AND PROCEED TO NEWCASTLE TAXI RANK RETURN TO NQUTHU ALONG THE		
12.4	FROM NQUTHU ROUTE AND RE	TURN ALONG THE FORWARD ROUTE IN REVERS		SSING WHICH BECOMES R9 PICKING UP AND DROPPING OFF EN		
12.5	2207GY2207J51	0047671 - NQUTHU TO VRYHEID				
	BECOMES R14	AND PROCEED TO JUNCTION OF VRYHEID AND I	MELMOTH ROADS V	BECOMES R9,PROCEED ALONG MONDLO/GOBINSIMBI WHICH /HICH BECOMES R43 AND PROCEED TO UTRECHT STREET IN K AND RETURN ALONG THE FORWARD ROUTE IN REVERSE.		
12.6	2207GY1205GJ10047654 - NQUTU TO JOHANNESBURG FROM NQUTHU TAXI RANK R66 PROCEED TO MNYANDU CROSSING TURN LEFT TO R33/R68 BYPASS DUNDEE ALONG VICTORIA STREET, INTO KAREL LANDMAN, JOINING R68, RIGHT INTO AND LONG N11, BY PASS NEWCASTLE AND PROCEEDING THROUGH VOLKRUST ALONG JOUBERT STREET INTO DAN PIENAAR STREET (R543) INTO AND ALONG R23 TO STANDERTON, PASSING THROUGH STANDERTON, ALONG BOTHA STREET, LOMBARD STREET, KROG STREET INTO R23 BY PASSING GREYLINGSTAD AND BALFOUR TOWARDS HEIDELBERG, TURN RIGHT INTO N3, PROCEED DIRECT INTO VOSLOORUS TAXI RANK AND PROCEED INTO AND ALONG N17 TO GERMISTON TAXI RANK, OFF LOADING ONLY AND PROCEED DIRECT TO M2 INTO AND ALONG M12, PEASE ROAD INTO BARA CITY TAXI RANK AND RETURN INTO NQUTHU ALONG THE FORWARD ROUTE IN REVERSE.					
12.7		0047655 - NQUTU TO JOHANNESBURG CBD AXI RANK INTO R34 TO BLOODRIVER, BYPASSIN	IG UTRECHT, RIGHT	INTO N11 AND PROCEED AS IN ROUTE (JOHANNESBURG)		
12.8	FROM NQUTHU			INI ALONG R66 AT KWALINI TURN LEFT INTO AND ALONG NK AND RETURN THE FORWARD ROUTE IN REVERSE.		
12.9	2207GY2207BP1	0047658 - NQUTHU TO DUNDEE				
		TAXI RANK, INTO P36/2 INTO R68, LEFT INTO R3 UTHU ALONG THE FORWARD ROUTE IN REVERS		REET, RIGHT INTO SMITH STREET INTO DUNDEE TAXI RANK AND		
12.10	FROM NQUTHU	0047659 - NQUTU TO NONDWENI TAXI RANK TO NONDWENI TAXI RANK ALONG M G DOWN PASSENGERS EN ROUTE.	iain Road (P36-2 An	ID RETURN ALONG THE FORWARD ROUTE IN REVERSE.(PICKING		
12.11	FROM NONDWE R34 AND PROCE			NDLO - VRYHEID ROAD CROSSING WHICH IS R17, TURN LEFT INTO ND TURN LEFT INTO VRYHEID TAXI RANK AND RETURN ALONG		
12.12	2207GY2206YH1	0047661 - NQUTHU TO ULUNDI				
	T-JUNCTION FR			IANGO ALONG R68, TURN LEFT TO GRAVEL ROAD P432 DOWN TO A AND ALONG R66 INTO ULUNDI TAXI RANK AND RETURN WITH SOME		
12.13	2207GY2202DH1	10047662 - NQUTHU TO LADYSMITH				
	KAREL LANDMA	N STREET, JOINING R68 AND PROCEED ALONG	R68, BYPASSING GI	EE, PASSING THROUGH DUNDEE ALONG VICTORIA STREET, INTO .ENCOE, LEFT INTO ALONG N11-2 TO LADYSMITH. AT THE FIRST IK AND RETURN ALONG THE FORWARDS ROUTE IN REVERSE		
12.14	2207GY22068T1	0047663 - NQUTHU TO PIETERMARITZBURG				
	FROM NQUTHU TAXI RANK PROCEED AS PER ROUTE 31 TO LADYSMITH. UPON ENTERING LAD TO PIETERMARITZBURG VIA DUNDEE VIA WHICH BECOMES R33/R68 VIA GLENCOE R1YSMITH TURN LEFT AT THE FIRST TRAFFIC LIGHT INTO AND ALONG R44 INTO P325 BECOMING P544,INTO R103 BYPASSING COLENSO INTO N3 AND PROCEED DIRECT TO PIETERMARITZBURG. ENTERING PIETERMARITZBURG LEFT INTO THE CHURCH STREET OFF-RAMP, RIGHT INTO CHURCH STREET AND PROCEEDS INTO THE APPROVED TAXI RANK OFF CHURCH STREET AND RETURN ALONG THE FORWARD ROUTE IN REVERSE.					
12.15	FROM NQUTHU	2207GY2207GY00047664 - NQUTU TO QHUDENI FROM NQUTHU TAXI RANK INTO AND ALONG R68 AND AND TURN RIGHT INTO P16/3 TO P32 KWABALOYI QHUDENI AND RETURN TO NQUTHU WITH ALONG THE FOWARD ROUTE IN REVERSE.				
12.16		00047665 - SIBONGILE TO NQUTU LE ALONG L1993 INTO R68 AND PROCEED INTO I	NQUTHU TAXI RANK	AND RETURN.		
12.17		00047666 - MABULULWANE TO NQUTU LWANE SUB TAXI RANK INTO AND ALONG D1297	INTO R68 AND PRO	CEED TO NQUTHU TAXI RANK AND RETURN.		



transport

Province of KwaZulu-Natal

Department:

Transport

GAZETTE LGKZNG35-2023-NOV

REGION: ALL

12.18	2207GY2207GY00047672 - ZICOLE TO NQUTU FROM KWAMBATHA TRADING STORE INTO AND ALONG D1347,RIGHT INTO P54 AND PROCEED TO NQUTHU TAXI RANK AND RETURN ALONG THE FORWARD ROUTE IN REVERSE.
12.19	2207GY2207GY00047673 - ST. AUGUSTINE TO NQUTU FROM AUGUSTINE'S SCHOOL INTO AND ALONG D1361,RIGHT INTO R68 AND PROCEED TO NQUTHU TAXI RANK AND RETURN ALONG THE FORWARD ROUTE IN RESERVE.
12.20	2207GY2207GY00047674 - SILUTSHANA TO NQUTU FROM SILUTSHANA SUB RANK INTO AND ALONG R68 TO NQUTHU TAXI RANK AND RETURN ALONG THE FORWARD ROUTE IN RESERVE
12.21	2207GY2207GY00047675 - HLATHI DAM TO NQUTU FROM HLATHI DAM SUB RANK INTO AND ALONG R68 TO NQUTHU TAXI RANK AND RETURN ALONG THE FORWARD ROUTE IN RESERVE.
12.22	2207GY2207GY00047676 - ISANDLWANA TO NQUTHU FROM ISANDLWANA SUB RANK INTO AND ALONG P58,TURN LEFT INTO R68 AND PROCEED TO NQUTHU TAXI RANK AND RETURN ALONG THE FORWARD ROUTE IN REVERSE.
12.23	2207GY2207GY00047678 - NCEPHENI TO NQUTU FROM NCEPHENI SUB TAXI RANK INTO AND ALONG P58,TURN INTO R68 AND PROCEED TO NQUTHU TAXI RANK AND RETURN ALONG THE FORWARD ROUTE IN RESERVE.
12.24	2207GY2207GY00050375 - MABULULWANE TO NQUTU FROM MABULULWANE SUB TAXI RANK INTO AND ALONG D1297 INTO R68 AND PROCEED TO NQUTHU TAXI RANK AND RETURN.
12.25	2207GY2207GY00050409 - HLAZAKAZI TO NQUTHO FROM HLAZAKAZI SUB TAXI RANK INTO AND ALONG D1362, INTO R68 AND PROCEED TO NQUTHU TAXI RANK AND RETURN.
12.26	2207GY2207GY00050410 - MBOKODWENI TO NQUTU FROM MBOKODWE TO NQUTHU INTO AND ALONG L1992, INTO R68 PROCEED TO NQUTHU TAXI RANK AND RETURN.
12.27	2207GY2207GY00050411 - GRACE SUB TO NQUTU FROM GRACE SUB RANK INTO AND ALONG P53 TO NQUTHU TAXI RANK AND RETURN.
12.28	2207GY2207GY00050414 - GRACE SUB TO MONDLO FROM GRACE SUB RANK TO MONDLO ALONG P411 AND RETURN.
12.29	2207GY2207GY00050417 - GRACE SUB TO KINGSLEY FROM GRACE SUB RANK TO KINGSLEY, INTO AND ALONG P54 TO BLOODRIVER, LEFT INTO P34-2, INTO P33, LEFT INTO KINGSLEY, INTO AN APPROVED TAXI RANK AND RETURN.

		transport Department: Transport Province of KwaZulu-Natal		GAZETTE LGKZNG35-2023-NOV REGION: ALL		
1)	Application Nur	nber: APP0166077	2)	Gazette Number: LGKZNG35-2023-NOV		
3)	Applicant: SM N ID NO. 51020704 Association: NO		4)	Applicant Address: P O BOX 436 NQUTHU		
5)	Existing Licence ID NO. NOT APP	e Holder: NOT APPLICABLE LICABLE	6)	3135 Existing Licence Holder Address: NOT APPLICABLE		
7)	Type of applicat	tion: NEW OPERATING LICENCE	8)	Operating Licence Number: LGKZN0203000327		
9)	Vehicle Type: M		10)	1 X 15 (SEATED) + 0 (STANDING)		
11)	Region: UMZIN					
12.1	2207GY2207GY0 PASSENGERS E		HIN THE PROVIN	ICE OF KZN ONLY. NO PICKING UP OR SETTING DOWN OF		
12.2)0050413 - GRACE SUB TO NZIMANDE UB RANK, INTO AND ALONG P54, INTO R34, RIGHT II	NTO P251 AND P	ROCEED TO NZIMANDE MINE AND RETURN.		
12.3	FROM NQUTHU THROUGH ESHO STANGER AND STATION AND P SMITH STREET,	DWE, PROCEED ALONG R66,RIGHT INTO R102 TO NO TO N2,RIGHT INTO R1020/N2 AND PROCEED DIRECT ROCEED ALONG UMNGENI ROAD INTO SOLDIERS W RIGHT INTO WARWICK AVENUE, INTO UNIVERSITY A	GINGINDLOVU AI TO DURBAN INT /AY, RIGHT INTO \VENUE TAXI RA	PASSING THROUGH MELMOTH, RIGHT INTO R66 PASSING ND PROCEED TO STANGER ALONG R102, PASSING THROUGH O R102 INTO UMNGENI ROAD (R102) SETTING DOWN AT DURBAN LEOPOLD STREET, LEFT INTO MARKET STREET,RIGHT INTO NK AND RETURN ALONG WARWICK AVENUE, RIGHT INTO ALICE NQUTHU ALONG THE FORWARD ROUTE IN REVERSE.		
12.4	FROM NQUTHU NEWCASTLE,IN			R,INTO R34(P41),INTO R37,LEFT INTO N11 AND PROCEED TO NEWCASTLE TAXI RANK RETURN TO NQUTHU ALONG THE		
12.5	FROM NQUTHU	0047669 - NQUTHU TO EMONDLO TO EMONDLO TAXI RANK ALONG P54,TURN OFF AT TURN ALONG THE FORWARD ROUTE IN REVERSE.	MASONDO CRO	SSING WHICH BECOMES R9 PICKING UP AND DROPPING OFF EN		
12.6		0047671 - NQUTHU TO VRYHEID				
	BECOMES R14 A	FROM NQUTHU INTO AND ALONG P54, TURN OFF AT MASONDO CROSSING WHICH BECOMES R9, PROCEED ALONG MONDLO/GOBINSIMBI WHICH BECOMES R14 AND PROCEED TO JUNCTION OF VRYHEID AND MELMOTH ROADS WHICH BECOMES R43 AND PROCEED TO UTRECHT STREET IN VRYHEID.AT THE FIRST ROBOT, TURN RIGHT AND SHORT LEFT VRYHEID TAXI RANK AND RETURN ALONG THE FORWARD ROUTE IN REVERSE.				
12.7	2207GY2207EP1	0047677 - NQUTHU TO NKANDLA				
		TAXI RANK INTO AND ALONG R68 TO FORT LOUIS, IN ROUTE IN REVERSE.	NTO AND ALONG	P50-3 STRAIGHT TO NKANDLA TAXI RANK AND RETURN ALONG		
12.8	FROM NQUTHU LANDMAN, JOIN DAN PIENAAR S KROG STREET I VOSLOORUS TA	ING R68, RIGHT INTO AND LONG N11, BY PASS NEW TREET (R543) INTO AND ALONG R23 TO STANDERT NTO R23 BY PASSING GREYLINGSTAD AND BALFOU	CASTLE AND PR ON,PASSING THE IR TOWARDS HE GERMISTON TAX	R33/R68 BYPASS DUNDEE ALONG VICTORIA STREET, INTO KAREL COCEEDING THROUGH VOLKRUST ALONG JOUBERT STREET INTO ROUGH STANDERTON, ALONG BOTHA STREET, LOMBARD STREET, IDELBERG, TURN RIGHT INTO N3, PROCEED DIRECT INTO I RANK, OFF LOADING ONLY AND PROCEED DIRECT TO M2 INTO THU ALONG THE FORWARD ROUTE IN REVERSE.		
12.9	FROM NQUTHU			NI ALONG R66 AT KWALINI TURN LEFT INTO AND ALONG NK AND RETURN THE FORWARD ROUTE IN REVERSE.		
12.10	2207GY2207BP1	0047658 - NQUTHU TO DUNDEE				
		TAXI RANK, INTO P36/2 INTO R68, LEFT INTO R33 IN UTHU ALONG THE FORWARD ROUTE IN REVERSE.	TO VICTORIA ST	REET, RIGHT INTO SMITH STREET INTO DUNDEE TAXI RANK AND		
12.11	FROM NQUTHU	0047659 - NQUTU TO NONDWENI TAXI RANK TO NONDWENI TAXI RANK ALONG MAIN G DOWN PASSENGERS EN ROUTE.	ROAD (P36-2 AN	D RETURN ALONG THE FORWARD ROUTE IN REVERSE.(PICKING		
12.12	FROM NONDWE R34 AND PROCE			IDLO - VRYHEID ROAD CROSSING WHICH IS R17, TURN LEFT INTO ND TURN LEFT INTO VRYHEID TAXI RANK AND RETURN ALONG		
12.13	2207GY2206YH1	0047661 - NQUTHU TO ULUNDI				
	T-JUNCTION FR			ANGO ALONG R68, TURN LEFT TO GRAVEL ROAD P432 DOWN TO A ND ALONG R66 INTO ULUNDI TAXI RANK AND RETURN WITH SOME		
12.14	FROM NQUTHU)0047664 - NQUTU TO QHUDENI TAXI RANK INTO AND ALONG R68 AND AND TURN F WARD ROUTE IN REVERSE.	RIGHT INTO P16/3	3 TO P32 KWABALOYI QHUDENI AND RETURN TO NQUTHU WITH		
12.15	FROM KWAMBA FORWARD ROU	TE IN REVERSE.	IT INTO P54 AND	PROCEED TO NQUTHU TAXI RANK AND RETURN ALONG THE		
12.16	FROM AUGUSTI ROUTE IN RESE	2207GY2207GY00047673 - ST. AUGUSTINE TO NQUTU FROM AUGUSTINE'S SCHOOL INTO AND ALONG D1361,RIGHT INTO R68 AND PROCEED TO NQUTHU TAXI RANK AND RETURN ALONG THE FORWARD ROUTE IN RESERVE.				
12.17		0047674 - SILUTSHANA TO NQUTU ANA SUB RANK INTO AND ALONG R68 TO NQUTHU T	AXI RANK AND F	RETURN ALONG THE FORWARD ROUTE IN RESERVE		



Province of KwaZulu-Natal

GAZETTE

LGKZNG35-2023-NOV **REGION: ALL**

2207GY2207GY00047675 - HLATHI DAM TO NQUTU FROM HLATHI DAM SUB RANK INTO AND ALONG R68 TO NQUTHU TAXI RANK AND RETURN ALONG THE FORWARD ROUTE IN RESERVE.
2207GY2207GY00047676 - ISANDLWANA TO NQUTHU FROM ISANDLWANA SUB RANK INTO AND ALONG P58,TURN LEFT INTO R68 AND PROCEED TO NQUTHU TAXI RANK AND RETURN ALONG THE FORWARD ROUTE IN REVERSE.
2207GY2207GY00047678 - NCEPHENI TO NQUTU FROM NCEPHENI SUB TAXI RANK INTO AND ALONG P58, TURN INTO R68 AND PROCEED TO NQUTHU TAXI RANK AND RETURN ALONG THE FORWARD ROUTE IN RESERVE.
2207GY2207GY00050375 - MABULULWANE TO NQUTU FROM MABULULWANE SUB TAXI RANK INTO AND ALONG D1297 INTO R68 AND PROCEED TO NQUTHU TAXI RANK AND RETURN.
2207GY2207GY00050409 - HLAZAKAZI TO NQUTHO FROM HLAZAKAZI SUB TAXI RANK INTO AND ALONG D1362, INTO R68 AND PROCEED TO NQUTHU TAXI RANK AND RETURN.
2207GY2207GY00050410 - MBOKODWENI TO NQUTU FROM MBOKODWE TO NQUTHU INTO AND ALONG L1992, INTO R68 PROCEED TO NQUTHU TAXI RANK AND RETURN.
2207GY2207GY00050411 - GRACE SUB TO NQUTU FROM GRACE SUB RANK INTO AND ALONG P53 TO NQUTHU TAXI RANK AND RETURN.
2207GY2207GY00050414 - GRACE SUB TO MONDLO FROM GRACE SUB RANK TO MONDLO ALONG P411 AND RETURN.
2207GY2207GY00050415 - GRACE SUB TO DUNDEE FROM GRACE SUB RANK TO DUNDEE, INTO AND ALONG P54, LEFT INTO AND ALONG P34-2, INTO P33 INTO VICTORIA STREET, RIGHT INTO SMITH STREET, INTO THE DUNDEE TAXI RANK AND RETURN.
2207GY2207GY00050416 - GRACE SUB TO VRYHEID FROM GRACE SUB RANK TO VRYHEID, INTO AND ALONG P54, RIGHT INTO AND ALONG P34-2, INTO KERK –CHURCH STREET, TO THE VRYHEID TAXI RANK AND RETURN,
2207GY2207GY00050418 - GRACE SUB TO UTRECHT FROM GRACE SUB TAXI RANK, INTO AND ALONG P54, INTO R34 (P41), AND PROCEED TO UTRECHT, LEFT INTO UTRECHT TAXI RANK AND RETURN.

		transport		GAZETTE	
2		Department:		•••	
Z		Transport Province of KwaZulu-Natal		LGKZNG35-2023-NOV REGION: ALL	
1)	Application Nur	nber: APP0166438	2)	Gazette Number: LGKZNG35-2023-NOV	
3)	Applicant: MR M ID NO. 5807255	/TSHALI	4)	Applicant Address: PO BOX 1264 WASBANK	
5)	Existing Licenc ID NO. NOT APP	e Holder: NOT APPLICABLE PLICABLE	6)	2920 Existing Licence Holder Address: NOT APPLICABLE	
7)	Type of applica	tion: NEW OPERATING LICENCE	8)	Operating Licence Number: LGKZN0203000731	
9)	Vehicle Type: N	IINIBUS	10)	1 X 15 (SEATED) + 0 (STANDING)	
11)	Region: UMZIN	YATHI			
12.1	21004P2100BF1	0047597 - DUNDEE TO NQUTU			
	PROCEED ALON	IG VICTORIA STREET (R68), FOLLOW R68/R33, TUR TO P36/2, PROCEED ALONG P36/2 TURN LEFT INTO	N RIGHT INTO R6	ITH STREET, TURN RIGHT INTO VICTORIA STREET (R68), 8 FOLLOW R68 TO NQUTHU, TURN RIGHT AT NQUTHU (R68/P54), NK, OFFLOAD, LOAD AND ALONG THE FORWARD ROUTE IN	
	BETWEEN DUN	DEE TAXI ASSOCIATION AND NQUTHU TAXI ASSOCI Y ONLY BE ALLOCATED TO THOSE MEMBERS AND	IATION DATED 20	CONDUCTED STRICTLY AND IN ACCORDANCE WITH AGREEMENT 06. 01. 03. HICH SPECIFICALLY APPLICATION HAVE BEEN MADE AND	
12.2	21004P2207CF0	0047599 - DUNDEE TO ANNIEVILLE			
	PROCEED ALON TURN RIGHT IN	TAXI RANK TURN RIGHT INTO SMITH STREET, PRO IG VICTORIA STREET (R68), TURN RIGHT INTO KAR TO R621 PROCEED ALONG R621 TO HATTINGSPRUI	L LANDMAN STRE	ITH STREET, TURN RIGHT INTO VICTORIA STREET (R68), EET, PROCEED ALONG KARL LANDMAN STREET, FOLLOW R68 TO DANNHAUSER, FOLLOW R621, TURN RIGHT INTO P38, AND RETURN ALONG THE FORWARD ROUTE IN REVERSE.	
	CONDITIONS: N	O PICK UP ALLOWED AT ANNIVILLE AS PER THE IN	STRUCTION OF D	UNDEE TAXI ASSOCIATION.	
	PROCEED ALON STREET, PROC	TAXI RANK TURN RIGHT INTO SMITH STREET, PRO IG VICTORIA STREET (R68), TURN LEFT INTO BROV	VNING STREET, P YLL STREET, PRC	ITH STREET, TURN RIGHT INTO VICTORIA STREET (R68), ROCEED ALONG BROWNING STREET, TURN RIGHT INTO UNION VGEED ALONG ARGYLL STREET TO P272 FOLLOW P272 TO WARD ROUTE IN REVERSE.	
12.3	21004P2100M11	0047600 - DUNDEE TO GERMISTON			
	(R68), PROCEEI FOLLOW R68, T INTO N11, FOLL FOLLOW R34 TC INTO N3, FOLLC (R21/MET43), PF WITH N3, TO N1) ALONG VICTORIA STREET (R68), TURN RIGHT INT URN RIGHT INTO R621, FOLLOW TO N11 TO HATTIN OW N11 TO NEWCASTLE, PROCEED THOUGH NEW) VREDE, FOLLOW R34 TO CORNELIA (R103), FOLL W N3 TO HEIDELBERG, PROCEED AND ALONG N3 30CEED TO BOKSBURG/VOSLOORUS TAXI RANK PI	O KARL LANDMAI IGSPRUIT, FOLLO CASTLE TURN LE OW R103, FOLLO TO VOSLOORUS, ROCEED ALONG	CEED ALONG SMITH STREET, TURN RIGHT INTO VICTORIA STREET N STREET, PROCEED ALONG KARL LANDMAN STREET (R68), W R621 TO DANNHAUSER, FOLLOW R621 TO N11, TURN RIGHT FT INTO R34 TOWARD (MEMEL), PROCEED ALONG R34 TO MEMEL, W R103 TO VILLIERS, PROCEED ALONG R103 AND TURN RIGHT PROCEED WITH N3 OFF RAMP INTO BARRY MARAIS ROAD BARRY MARAIS ROAD (R21/MET 43) ON RAMP, INTO N3, PROCEED RMISTON RAILWAY STATION TAXI RANK, OFFLOAD, LOAD AND	
	ALTERNATIVE FROM DUNDEE TAXI RANK PROCEED AS PER ROUTE 14.1 ABOVE UP TO NEWCASTLE. BYPASS NEWCASTLE AND PROCEED ALONG TO VOLKSRUS INTO LAINGSNEK STREET, PROCEED ALONG LAINGSNEK STREET, TURN LEFT INTO JOUBERT STREET, PROCEED ALONG JOUBERT STREET, TURN RIGHT INTO DAN PIENAAR STREET, PROCEED ALONG DUBERT STREET, TURN RIGHT INTO DAN PIENAAR STREET (K543), PROCEED ALONG DAN PIENAAR STREET, TURN RIGHT INTO DAN PIENAAR STREET (K543), PROCEED ALONG DAN PIENAAR STREET, TURN RIGHT INTO DAN PIENAAR STREET, PROCEED ALONG BOTHA STREET, TIRTO LOMBAARD STREET, TURN RIGHT INTO KROG STREET, PROCEED ALONG BOTHA STREET, TIRTO LOMBAARD STREET, TURN LEFT INTO KROG STREET, PROCEED ALONG KROG STREET, EXIT STANDERTON ON R23, FOLLOW R23 PAST GREYLINGSTAD, FOLLOW R23 PAST BALFOUR, FOLLOW R23 TO HEIDELBERG, AT HEIDELBERG TURN RIGHT INTO NA TOWARDS JOHANNESBURG, FOLLOW N3 TO VOSLOORUS, PROCEED WITH N3 OFF RAMP INTO BARRY MARAIS ROAD (R21/MET43), PROCEED TO BOXSBURG/VOKSLOORUS TAXI RANK, PROCEED ALONG BARRY MARAIS ROAD (R21/MET 43), ONRAMP INTO N3, PROCEED WITH N3 TO N17 INTERCHANGE, PROCEED WITH N3 RIGHT TO GERMISTON (N17 EAST), PROCEED WITH N17 OFF RAMP INTO BARAMP INTO DAS, PROCEED WITH N53 TO GERMISTON RAILWAY STATION TAXI RANK, OFFLOAD, LOAD AND RETURN ALONG THE FORWARD ROUTE IN REVERSE.				
12.4	21004P21003Q1	0047348 - DUNDEE TO POMEROY (VIA HELPMEKAAI	R)		
	PROCEED ALON R33 TO POMER	IG VICTORIA STREET, LEFT INTO WILSON STREET	(R33), PROCEED	ITH STREET, TURN RIGHT INTO VICTORIA STREET (R68), ALONG WILSON STREET, FOLLOW R33 TO HELPMEKAAR, FOLLOW E STREET, TURN LEFT INTO POMEROY TAXI RANK AND RETURN	
12.5		0047349 - DUNDEE TO DANNHAUSER			
	PROCEED ALON R621, PROCEED	IG VICTORIA STREET (R68), TURN INTO KARL LAND	MAN, PROCEED	ITH STREET, TURN RIGHT INTO VICTORIA STREET (R68), ALONG KARL LANDMAN STREET, FOLLOW R68 TURN RIGHT INTO , ACROSS THE BRIDGE INTO DANNHAUSER, TURN LEFT INTO MAIN RN ALONG THE FORWARD ROUTE IN REVERSE.	
12.6		0047594 - DUNDEE TO LADYSMITH			
	PROCEED ALON R614, PROCEED N11 STRAIGHT RIGHT INTO ILL CROWSHAW R0	IG VICTORIA STREET (R68), TURN RIGHT INTO KAR A LONG R614, TURN LEFT INTO R602, PROCEED AI TO NEWCASTLE ROAD, PROCEED ALONG NEWCAS NG STREET TAXI RANK, OFFLOAD ONLY. PROCEEL	L LANDMAN STRE LONG R602, TURN TLE ROAD, TURN ALONG ILLING S HT INTO LYELL R	ITH STREET, TURN RIGHT INTO VICTORIA STREET (R68), EET, PROCEED ALONG KARL LANDMAN STREET, TURN LEFT INTO I LEFT INTO N11, FOLLOW N11 TO LADYSMITH, PROCEED ALONG LEFT INTO WILLIS STREET, PROCEED WILLIS STREET, TURN STREET, TURN RIGHT INTO ALFRED STREET, TURN LEFT INTO OAD, PROCEED ALONG LYELL ROAD, AND TURN LEFT INTO TE IN REVERSE.	

		transport Department: Transport Province of KwaZulu-Natal	GAZETTE LGKZNG35-2023-NOV REGION: ALL
12.7	FROM DUNDEE	0047595 - DUNDEE TO SITHEMBILE TOWNSHIP, GL TAXI RANK TURN RIGHT INTO SMITH STREET, PR IG VICTORIA STREET (R68) TURN RIGHT INTO KA	ENCOE DCEED ALONG SMITH STREET, TURN RIGHT INTO VICTORIA STREET (R68), RL LANDMAN STREET, PROCEED ALONG KARL LANDMAN STREET, TURN LEFT INTO
	R614, PROCEED OFFLOAD, LOAD) ALONG R614 INTO GLENCOE, TURN LEFT INTO B) AND RETURN ALONG THE FORWARD ROUTE IN I	GGAR STREET OR UITHOEK STREET, ACROSS MAIN STREET TO SITHEMBILE,
12.8	FROM DUNDEE PROCEED ALON	IG VICTORIA STREET (R68), FOLLOW R68/R33, TUI	DCEED ALONG SMITH STREET, TURN RIGHT INTO VICTORIA STREET (R68), RN RIGHT INTO R68 FOLLOW R68 TO NQUTHU, TURN RIGHT AT NQUTHU (R68), RIGHT LOAD, LOAD, AND RETURN ALONG THE FORWARD ROUTE IN REVERSE.
12.9	ALTERNATIVE F JOHANNESBUR STREET, PROCI STREET, TURN INTO WANDERE FORWARD ROU ALTERNATIVE F N3 TOWARDS J PROCEED WITH COMMISSIONEF	G, TURN RIGHT INTO M2, PROCEED WITH M2 OFF EED WITH END STREET OFFRAMP INTO ANDERSO LEFT INTO COMMISSIONER STREET (R24), TURN F RS STREET, TURN LEFT INTO NOORD STREET (JC TE IN REVERSE. OUTE 2: FROM DUNDEE TAXI RANK PROCEED AS DHANNESBURG, FOLLOW N3 TO JOHANNESBURG I SIEMERT ROAD, INTO END STREET, INTO ANDER S STREET (R24), TURN RIGHT INTO RISSIK STREET	ED AS PER ROUTE ABOVE UP TO N3 AT HEIDELBERG, FOLLOW N3 TO RAMP INTO SIEMERT ROAD (M31), PROCEED WITH SIEMERT ROAD, INTO END N STREET, PROCEED WITH ANDERSON STREET, TURN RIGHT INTO NUGGET IGHT INTO RISSIK STREET (M9), TURN RIGHT INTO DE VILLIERS STREET, TURN LEFT HANNESBURG RAILWAY TAXI RANK), OFFLOAD, LOAD AND RETURN ALONG THE PER ROUTE ABOVE UP TO N3 AT HEIDELBERG. AT HEIDELBERG TURN RIGHT INTO TURN RIGHT INTO M2, PROCEED WITH M2 OFFRAMP INTO SIEMERT ROAD (M31), SON STREET, TURN RIGHT INTO NUGGET STREET, TURN RIGHT INTO '(M9), TURN RIGHT INTO DE VILLIERS STREET, TURN LEFT WANDERERS STREET, TION TAXI RANK), OFFLOAD, LOAD AND RETURN ALONG FORWARD ROUTE
12.10	FROM DUNDEE PROCEED ALON PROCEED ALON PROCEED ALON PROCEED ALON PROCEED TO C PIETERMARITZE RIGHT INTO JAB STREET TO CHI ALTERNATIVE: NEW GREYTOW JABU NDLOVU (TERMINAL NO1 EAST STREET, I	IG VICTORIA STREET (R68), TURN RIGHT INTÖ KA IG R614, TURN LEFT INTO R602, FOLLOW R602 TO IG R602, TURN LEFT INTO N11, FOLLOW N11 TO L OLENSO, BYPASSING COLENSO, TURN LEFT INTO BURG, TURN RIGHT AT BHAMBATHA (GREYTOWN IV NDLOVU (LOOP STREET), TURN RIGHT INTO BC JRCH STREET TERMINAL NO1 (CHURCH/ PINE) (KI IN ROAD LEFT INTO BHAMBATHA (GREYTOWN RO LOOP) STREET, RIGHT INTO BOSHOFF STREET, L (CHURCH / PINE) (KPC0031), AND RETURN INTO C	DCEED ALONG SMITH STREET, TURN RIGHT INTO VICTORIA STREET (R68), RL LANDMAN STREET, PROCEED ALONG KARL LANDMAN, TURN LEFT INTO R614, WASBANK, FOLLOW R602 TO WESSESNEK, FOLLOW R602 TO ELANDSLAAGTE, DYSMITH, TURN LEFT INTO P32, TURN RIGHT INTO P325, PROCEED TO P544, R103, PROCEED TO FREEF, TURN LEFT INTO N3, PROCEED WITH N3 TO ROAD) INTO CHURCH STREET, TURN LEFT INTO MASUKWANA (EAST STREET), TURN SHOFF STREET, TURN LEFT INTO PIET-MARITZ STREET, TURN LEFT INTO PINE 'C0031).
12.11	FROM DUNDEE RIGHT INTO HA WITH HAJEE JA COMMERCIAL S	JEE JAMAL STREET, PROCEED ALONG HAJEE JAM MAL STREET INTO FORESTDALE, OFFLOAD, LOAD TREET STRAIGHT INTO WILSON STREET, PROCE	DCEED ALONG SMITH STREET, TURN RIGHT INTO VICTORIA STREET (R68), TURN AL STREET, AND TURN RIGHT INTO PEACEVALE, OFFLOAD AND LOAD. PROCEED FROM FORESTDALE TURN RIGHT INTO COMMERCIAL STREET, PROCEED ALONG D ALONG WILSON STREET, TURN RIGHT INTO VICTORIA STREET (R68), PROCEED
12.12	2207BP2207BP0 FROM DUNDEE INTO BROWNIN RIGHT INTO UN	G STREET, AND PROCEED ALONG BROWNING STI	CEED ALONG SMITH STREET, TURN LEFT INTO VICTORIA STREET (R68), TURN LEFT REET STRAIGHT INTO MPATI ROAD, OFFLOAD, LOAD. FROM MPATI ROAD TURN IRN LEFT INTO KARL LANDMAN STREET TO PICK N PAY CENTRE, OFFLOAD, LOAD.
12.13	FROM DUNDEE PROCEED ALON BABANANGO, FI EMPANGENI (R: OFFLOAD, LOAI ALTERNATIVE FROM DUNDEE ALONG VICTOR	IG VICTORIA STREET (R68), FOLLOW R68/R33, TU OLLOW R68 UP TO R34, TURN RIGHT INTO R34, FC 34), PROCEED ALONG R34 TO EMPANGENI, STRAI D AND RETURN ALONG THE FORWARD ROUTE IN I TAXI RANK TURN RIGHT INTO SMITH STREET, PR IA STREET (R68), FOLLOW R68/R33 TO VRYHEID, 1	DCEED ALONG SMITH STREET, TURN LEFT INTO VICTORIA STREET (R68), PROCEED URN RIGHT INTO VRYHEID BYPASS (R34) PROCEED ALONG R34 TOWARDS ULUNDI
	ALONG VICTOR (R34), INTO R66 FOLLOW R34 TO	IA STREET (R68), FOLLOW R68/R33 TO VRYHEID, T , AND PROCEED TO ULUNDI TAXI RANK, OFFLOAI) NKWALENI, TURN LEFT TOWARDS EMPANGENI (URN RIGHT INTO VRYHEID BYPASS (R34) PROCEED ALONG R34 TOWARDS ULUNE) ONLY, FROM ULUNDI TAXI RANK RETURN TO R34, FOLLOW R34 TO MELMOTH, R34), PROCEED ALONG R34 TO EMPANGENI STRAIGHT INTO MAIN ROAD, TURN ID RETURN ALONG THE FORWARD ROUTE IN REVERSE.

		trancout		0 A 3ETTE
M		transport		GAZETTE
- Sh		Department:		LGKZNG35-2023-NOV
	State of Sta	Transport Province of KwaZulu-Natal		REGION: ALL
12.14	2202DH21004R1	0050923 - DUNDEE TO DURBAN ALTERNATI	/E ROUTE	
	MAIN ROAD (M3) MAIN ROAD M31 INTO J. S. MARV DUTCH ROAD (M (M4) TURN LEFT LOAD AND RETT ALTERNATIVE F FROM DUNDEE GREYTOWN RO ROAD (M31), PR STREET, TURN I STAPPLETON R N3 OFFRAMP IN WITH ALICE STF OSBORNE STREE ROUTE IN REVE CONDITIONS/RE PERMITTED ON RETURN ROUTE	1), TURN RIGHT INTO MOODLE STREET PIN I, PROCEED WITH OLD MAIN ROAD, TURN R VICK HIGHWAY (M13), PROCEED WITH J. S. 113), PROCEED WITH OLD DUTCH ROAD ST INTO ALBERT STREET, THEN UMGENI ROA JRN AS PER RETURN ROUTE BELOW AND T ROUTE TAXI RANK FOLLOW THE SAME ROUTE UP TAXI RANK FOLLOW THE SAME ROUTE UP 10CEED TO NEW HANOVER, AND PROCEED AD TO ONRAMP TO N3, PROCEED WITH N3, COEED WITH OLD MAID ROAD (M31), TURN RIGHT INTO OLD MAID ROAD (M31), PROCEI DAD (M5), TURN LEFT INTO J. S. MARWICK H TO OLD DUTCH ROAD (M13), PROCEED WITH REET (M4) TURN LEFT INTO ALBERT STREET IET TO OSBORNE TAXI RANK, OFFLOAD AN RSE. STRICTIONS NO PICKING UP OF PASSENGI THE RETURN JOURNEY BETWEEN DUNDEE I FROM DURBAN TO DUNDEE FROM OSBOU	ETOWN, AND OFFLOAD ONLY. PROCEED WI IGHT INTO STAPPLETON ROAD (M5) PROCE ARRWICK HIGHWAY (M13) ONRAMP, INTO N: RAIGHT INTO ALICE STREET, OFFLOAD ONL D, TURN LEFT INTO CRABBLE STREET, TUR HE REMAINDER OF THE FORWARD ROUTE I TO POMEROY, PROCEED TO TUGELA FERRY TO PIETERMARITZBURG, ENTERING ALONG BYPASS CATO RIDGE, PROCEED ALONG N: RIGHT INTO MODDLE STREET PINETOWN, C ED WITH OLD MAIN ROAD M31, TURN RIGHT IGHWAY (M13), PROCEED WITH J. S. MARW H OLD DUTCH ROAD STRAIGHT INTO ALICE ", THEN INTO UMGENI ROAD, TURN LEFT INT D LOAD AND RETURN AS PER RETURN ROU ERS IS ALLOWED ON THE FORWARD JOURN	Y, PROCEED TO KEATS DRIFT, PROCEED TO SNEW GREYTOWN ROAD, PROCEED WITH NEW 3- OFF RAMP INTO M13, LEFT INTO OLD MAIN OFFLOAD ONLY, PROCEED WITH MOODLE INTO STAPPLETON ROAD (M5) PROCEED WITH ICK HIGHWAY (M13), INTO N3, PROCEED WITH ICK HIGHWAY (M13), INTO N3, PROCEED WITH ICK ALGHWAY (M13), INTO N3, PROCEED WITH ICK ALGHWAY (M13), INTO N3, PROCEED WITH ICK ALGHWAY (M13), INTO N3, PROCEED ITO CRABBLE STREET, TURN LEFT INTO TE AND THE REMAINDER OF THE FORWARD IEY, NO SETTING DOWN OF PASSENGERS IS JE JOIN EPSON ROAD, UMGENI ROAD INTO
	ROUTE IN REVE	RSE.		
12.15		0050946 - DUNDEE TO SIBONGILE TOWNSH		
	VICTORIA STRE	TAXI RANK TURN RIGHT INTO SMITH STREE ET (R68), TURN LEFT INTO CONRHILL STRE LONG THE FORWARD ROUTE IN REVERSE.	T, PROCEED ALONG SMITH STREET, PROCE ET, AND PROCEED ALONG CORNHILL STREE	EED ALONG SMITH STREET, TURN RIGHT INTO ET STRAIGHT INTO SIBONGILE. OFFLOAD, LOAD
12.16	2207BP2207BP0	0050947 - DUNDEE TO RORKE'S DRIFT (VIA	BON DOU/DE WAAL).	
	PROCEED ALON	IG VICTORIA STREET (R68), TURN LEFT INT		RIGHT INTO VICTORIA STREET (R68), WILSON STREET, FOLLOW R33, TURN LEFT ND AND RETURN ALONG THE FORWARD ROUTE
12.17	2207BP2207BP0	0050948 - DUNDEE TO WASBANK		
	ALONG VICTORI	TAXI RANK RIGHT INTO SMITH STREET, PR IA STREET (R68), FOLLOW P33-2, PROCEED RANK, OFFLOAD, LOAD, RETURN ALONG TH		NTO VICTORIA STREET (R68), PROCEED NG P33-2, TURN LEFT INTO STATION STREET,
12.18	2207BP2207BP0	0050950 - DUNDEE TO VRYHEID		
	WITH R68/33 BE RANK, OFFLOAD CRESCENT, TUP CRESCENT, PRO	COMING R33, PROCEED WITH R33(P34-3) T(O ONLY. FROM VRYHEID TAXI RANK TURN L RN LEFT INTO RAILWAY STATION TAXI RANK) VRYHEID TOWN STRAIGHT INTO CHURCH EFT INTO CHURCH STREET, PROCEED ALOI (, AND OFFLOAD ONLY. FROM RAILWAY STA (INTO VRYHEID TAXI RANK, LOAD ONLY AN	LEFT INTO VICTORIA STREET (R68), PROCEED STREET, TURN RIGHT INTO VRYHEID TAXI NG CHURCH STREET STRAIGHT INTO STRETCH ITION TAXI RANK TURN RIGHT INTO STRECH D RETURN ALONG CHURCH STREET, INTO R33
12.19	2207BP2207BP0	0050958 - DUNDEE TO DUNDEE HOSPITAL		
	VICTORIA STRE	TAXI RANK TURN RIGHT INTO SMITH STREE ET (R68), TURN LEFT INTO CORPORATION S RD ROUTE IN REVERSE.	T, PROCEED ALONG SMITH STREET, PROC TREET, PROCEED STRAIGHT INTO DUNDEE	EED ALONG SMITH STREET, TURN RIGHT INTO HOSPITAL, OFFLOAD, LOAD AND RETURN
12.20	2207BP2207BP0	0050960 - DUNDEE TO STRATHMORE PARK		
	FROM DUNDEE TURN RIGHT INT	TAXI RANK TURN RIGHT INTO SMITH STREE TO STRATHMORE, OFFLOAD, LOAD AND RE	T, PROCEED ALONG SMITH STREET, TURN TURN ALONG FORWARD ROUTE IN REVERS	RIGHT INTO VICTORIA STREET (R68), AND E.
12.21	21004P2100F610	0047346 - DUNDEE TO NEWCASTLE		
	PROCEED ALON INTO R621 PROC TO NEWCASTLE	IG VICTORIA STREET (R68), TURN RIGHT IN CEED ALONG R621 TO HATTINGSPRUIT, FOI OFF RAMP, LEFT TO NEWCASTLE (ALLEN	LOW R621 TO DANNHAUSER, FOLLOW R62 STREET), PROCEED ALONG ALLEN STREET	NG KARL LANDMAN, FOLLOW R68 TÜRN RIGHT 1 TO N11, TURN RIGHT INTO N11, FOLLOW N11



transport Department: Transport Province of KwaZulu-Natal GAZETTE LGKZNG35-2023-NOV

REGION: ALL

12.22 21004P21006800047601 - CONDITIONS/RESTRICTIONS

1. PASSENGERS MAY BE PICKED UP AND / OR SET DOWN ONLY DESIGNATED TAXI RANKS OR TAXI STOPS, WHICH SHALL EXCLUDE BUS STOPS.

2. ON THE INBOUND TRIP TO DURBAN, PIETERMARITZBURG, EMPANGENI, GERMISTON, VRYHEID, LADYSMITH, AND JOHANNESBURG NO PASSENGERS MAY BE PICKED UP ENROUTE FROM LEAVING THE MAGISTERIAL OF DUNDEE UNTIL REACHING THE DESTINATION RANK.

3. ON THE RETURN TRIP TO DUNDEE, NO PASSENGERS MAY BE SET DOWN UNTIL REACHING THE MAGISTERIAL DISTRICT OF DUNDEE.

4. ENTRY OR RANKING ON PRIVATE PROPERTY IS NOT PERMITTED WITHOUT THE WRITTEN PERMISSION OF THE LANDLORD, A COPY OF WHICH MUST BE SUPPLIED TO THE BOARD BEFORE UPLIFTING THE OPERATING LICENCE

5. WITHOUT HAVING ENTERED INTO AN AGREEMENT WITH THE OTHER OPERATORS ON A COMMON ROUTE, AS CONTEMPLATED BY SECTION 88 (2) (B) OF ACT 22 OF 2000, PICKING UP OR SETTING DOWN OF PASSENGERS ON SUCH ROUTE IS NOT PERMITTED. A COPY OF SUCH AGREEMENT MUST BE SUPPLIED TO THE BOARD.

6. AT RANKS, WHETHER ON-STREET OR OFF-STREET, ONLY THE TAXIS THAT CAN BE ACCOMMODATED IN THE DEMARCATED AREA MAY OCCUPY THE RANK, EXCESS VEHICLES MUST HOLD ELSEWHERE AT DESIGNATED HOLDING ARREARS.

7. RANK PERMITS OR LETTERS OF AUTHORITY MUST BE PRODUCED WHEN UPLIFTING, IN RESPECT OF ALL RANKS IN MUNICIPAL ARREARS, IN PARTICULAR MAJOR TOWNS AND CITIES AND IN PARTICULAR IN RESPECT OF INTER-PROVINCIAL DESTINATIONS.

8. THE VEHICLE MUST BE COVERED BY MOTOR VEHICLE INSURANCE AS WELL AS PERSONAL LIABILITY INSURANCE.

9. THE ALLOCATION OF ANY ROUTE OR PORTION OF HE ROUTE IS SUBJECT TO THE CONDITION THAT HAS BEEN APPROVED AND ALLOCATED IN GOOD FAITH AND SUCH ROUTE WILL BE INVALID SHOULD IT TRANSPIRE THAT THE ROUTE OR PORTION THEREOF WILL, OR HAS CAUSED CONFLICT DUE TO IT HAVING BEEN APPROVED BASED ON INCORRECT OR FALSE INFORMATION SUPPLIED TO THE BOARD, OR AS A RESULT OF AN ERROR. IN SUCH INSTANCE THE OPERATING LICENCE MUST BE RETURNED TO THE BOARD FOR CORRECTION.

		transport Department: Transport Province of KwaZulu-Natal		GAZETTE LGKZNG35-2023-NOV REGION: ALL		
1)	Application Nun	nber: APP0166441	2)	Gazette Number: LGKZNG35-2023-NOV		
3)	Applicant: MR M ID NO. 58072558	ITSHALI	2) 4)	Applicant Address: PO BOX 1264 DUNDEE 2920		
5)	Existing Licence ID NO. NOT APP	Holder: NOT APPLICABLE	6)	Existing Licence Holder Address: NOT APPLICABLE		
7)	Type of applicat	ion: NEW OPERATING LICENCE	8)	Operating Licence Number: LGKZN0203000730		
9)	Vehicle Type: M		10)	1 X 15 (SEATED) + 0 (STANDING)		
11)	Region: UMZIN	ΆΤΗΙ	,			
12.1	21004P2100BF10	047597 - DUNDEE TO NQUTU				
	PROCEED ALON ACROSS P54 IN REVERSE. CONDITIONS / R THE PICKING UF BETWEEN DUNI	IG VICTORIA STREET (R68), FOLLOW R68/R33, TI TO P36/2, PROCEED ALONG P36/2 TURN LEFT IN ESTRICTIONS P AND SETTING DOWN OF PASSENGERS ON THII DEE TAXI ASSOCIATION AND NQUTHU TAXI ASSO (ONLY BE ALLOCATED TO THOSE MEMBERS AN	URN RIGHT INTO RE TO NQUTU TAXI RA S ROUTE MUST BE DCIATION DATED 20	ITH STREET, TURN RIGHT INTO VICTORIA STREET (R68), 8 FOLLOW R68 TO NQUTHU, TURN RIGHT AT NQUTHU (R68/P54), NK, OFFLOAD, LOAD AND ALONG THE FORWARD ROUTE IN CONDUCTED STRICTLY AND IN ACCORDANCE WITH AGREEMENT 06. 01. 03. HICH SPECIFICALLY APPLICATION HAVE BEEN MADE AND		
12.2	21004P2207CF0	0047599 - DUNDEE TO ANNIEVILLE				
	PROCEED ALON TURN RIGHT INT PROCEED ALON CONDITIONS: N ALTERNATIVE 2 FROM DUNDEE PROCEED ALON STREET, PROCE	IG VICTORIA STREET (R68), TURN RIGHT INTÓ K 'O R621 PROCEED ALONG R621 TO HATTINGSPF IG P38 TO ANNIEVILLE, KWAMDAKANE TAXI RAN D PICK UP ALLOWED AT ANNIVILLE AS PER THE TAXI RANK TURN RIGHT INTO SMITH STREET, PI IG VICTORIA STREET (R68), TURN LEFT INTO BR	ARL LANDMAN STR RUIT, FOLLOW R621 IK, OFFLOAD, LOAD INSTRUCTION OF E ROCEED ALONG SM OWNING STREET, PRO GYLL STREET, PRO	ITH STREET, TURN RIGHT INTO VICTORIA STREET (R68), ROCEED ALONG BROWNING STREET, TURN RIGHT INTO UNION DCEED ALONG ARGYLL STREET TO P272 FOLLOW P272 TO		
12.3	ALTERNATIVE 1 (R68), PROCEEL FOLLOW R68, TI INTO N11, FOLL FOLLOW R34 TC INTO N3, FOLLO (R21/MET43), PF WITH N3, TO N1 RETURN ALONG ALTERNATIVE F TO VOLKSRUS STREET, TURN I STANDERTON (I TURN LEFT INTC PAST BALFOUR PROCEED WITH BARRY MARAIS EAST), PROCEE	ALONG VICTORIA STREET (R68), TURN RIGHT I JRN RIGHT INTO R621, FOLLOW TO N11 TO HAT JW N11 TO NEWCASTLE, PROCEED THOUGH NE V VRDEF, FOLLOW R34 TO CORNELIA (R103), FO OCCED TO BOKSBURG/VOSLOORUS TAXI RANK 7 OFF RAMP INTO OLIVIER ROAD (M53), PROCEE THE FORWARD ROUTE IN REVERSE.ROM DUNDEE TAXI RANK PROCEED AS PER RO INTO LAINGSNEK STREET, PROCEED AS PER RO RIMO LINGSNEK STREET, PROCEED ALONG LA RIGHT INTO DAN PIENAAR STREET (R543), PRO 30THA STREET), PROCEED ALONG BTHA STREE FOLLOW R23 TO HEIDELBERG, AT HEIDELBERG N3 OFF RAMP INTO BARRY MARAIS ROAD (R21/ NCAD (R21/MET 43), ONRAMP INTO N3, PROCEE	NTO KARL LANDMA TINGSPRUIT, FOLLO SWCASTLE TURN LE SULOW R103, FOLLO 31 TO VOSLOORUS, CROCEED ALONG ED WITH M53 TO GE UTE 14.1 ABOVE UP INGSNEK STREET, T CEED ALONG DAN F ET, TURN LEFT INT ET, EXIT STANDERT 5 TURN RIGHT INTO MET43), PROCEED ID WITH N3 TO N17 13), PROCEED WITH 1 30, PROCEED WITH 1	CEED ALONG SMITH STREET, TURN RIGHT INTO VICTORIA STREET N STREET, PROCEED ALONG KARL LANDMAN STREET (R68), W R621 TO DANNHAUSER, FOLLOW R621 TO N11, TURN RIGHT FY INTO R34 TOWARD (MEMEL), PROCEED ALONG R34 TO MEMEL, W R103 TO VILLIERS, PROCEED ALONG R103 AND TURN RIGHT PROCEED WITH N3 OFF RAMP INTO BARRY MARAIS ROAD BARRY MARAIS ROAD (R21/MET 43) ON RAMP, INTO N3, PROCEED RMISTON RAILWAY STATION TAXI RANK, OFFLOAD, LOAD AND TO NEWCASTLE. BYPASS NEWCASTLE AND PROCEED ALONG N11 TURN LEFT INTO JOUBERT STREET, PROCEED ALONG JOUBERT VIENARS STREET, TURN RIGHT INTO R23, FOLLOW R23 TO O LOMBAARD STREET, TURN RIGHT INTO R23, FOLLOW R23 TO O LOMBAARD STREET, PROCEED ALONG LOWBAARD STREET, ON ON R23, FOLLOW R23 PAST GREYLINGSTAD, FOLLOW R23 N3 TOWARDS JOHANNESBURG, FOLLOW N3 TO VOSLOORUS, NTERCHANGE, PROCEED WITH N3 RIGHT TO GERMISTON (N17 V53 TO GERMISTON RAILWAY STATION TAXI RANK, OFFLOAD,		
12.4		0047348 - DUNDEE TO POMEROY (VIA HELPMEK				
	PROCEED ALON R33 TO POMERO	IG VICTORIA STREET, LEFT INTO WILSON STREE	ET (R33), PROCEED	ITH STREET, TURN RIGHT INTO VICTORIA STREET (R68), ALONG WILSON STREET, FOLLOW R33 TO HELPMEKAAR, FOLLOW E STREET, TURN LEFT INTO POMEROY TAXI RANK AND RETURN		
12.5		047349 - DUNDEE TO DANNHAUSER				
	PROCEED ALON R621, PROCEED	IG VICTORIA STREET (R68), TURN INTO KARL LA	NDMAN, PROCEED	ITH STREET, TURN RIGHT INTO VICTORIA STREET (R68), ALONG KARL LANDMAN STREET, FOLLOW R68 TURN RIGHT INTO , ACROSS THE BRIDGE INTO DANNHAUSER, TURN LEFT INTO MAIN RN ALONG THE FORWARD ROUTE IN REVERSE.		
12.6	21004P2100FF10	0047594 - DUNDEE TO LADYSMITH				
	PROCEED ALON R614, PROCEED N11 STRAIGHT RIGHT INTO ILLI CROWSHAW RC	21004P2100FF10047594 - DUNDEE TO LADYSMITH FROM DUNDEE TAXI RANK TURN RIGHT INTO SMITH STREET, PROCEED ALONG SMITH STREET, TURN RIGHT INTO VICTORIA STREET (R68), PROCEED ALONG VICTORIA STREET (R68), TURN RIGHT INTO KARL LANDMAN STREET, PROCEED ALONG KARL LANDMAN STREET, TURN LEFT INTO R614, PROCEED ALONG R614, TURN LEFT INTO R602, PROCEED ALONG R602, TURN LEFT INTO N11, FOLLOW N11 TO LADYSMITH, PROCEED ALONG R614, PROCEED ALONG R614, TURN LEFT INTO R602, PROCEED ALONG R602, TURN LEFT INTO N11, FOLLOW N11 TO LADYSMITH, PROCEED ALONG R614, PROCEED ALONG R614, TURN LEFT INTO R602, PROCEED ALONG R602, TURN LEFT INTO N11, FOLLOW N11 TO LADYSMITH, PROCEED ALONG R614, PROCEET ALONG R614, TURN LEFT INTO R602, PROCEED ALONG NUN LEFT INTO NILLIST STREET, PROCEED WILLIS STREET, TURN RIGHT INTO ILLING STREET TAXI RANK, OFFLOAD ONLY. PROCEED ALONG ILLING STREET, TURN RIGHT INTO ALFRED STREET, TURN LEFT INTO CROWSHAW ROAD, PROCEED ALONG CROWSHAW ROAD, STRAIGHT INTO LYELL ROAD, ROOLE DALONG LVELL ROAD, AND TURN LEFT INTO LADYSMITH TAXI RANK, OFFLOAD, LOAD AND RETURN ALONG THE FORWARD ROUTE IN REVERSE.				

		transport Department: Transport Province of KwaZulu-Nata l	GAZETTE LGKZNG35-2023-NOV REGION: ALL
12.7	21004P2100FF1	0047595 - DUNDEE TO SITHEMBILE TOWN	SHIP, GLENCOE
	PROCEED ALON R614, PROCEED	NG VICTORIA STREET (R68), TURN RIGHT I	EET, PROCEED ALONG SMITH STREET, TURN RIGHT INTO VICTORIA STREET (R68), NTO KARL LANDMAN STREET, PROCEED ALONG KARL LANDMAN STREET, TURN LEFT INTO INTO BIGGAR STREET OR UITHOEK STREET, ACROSS MAIN STREET TO SITHEMBILE, UTE IN REVERSE.
12.8	21004P2100BF1	0047596 - DUNDEE TO NKANDLA	
	PROCEED ALON	NG VICTORIA STREET (R68), FOLLOW R68/	EET, PROCEED ALONG SMITH STREET, TURN RIGHT INTO VICTORIA STREET (R68), R33, TURN RIGHT INTO R68 FOLLOW R68 TO NQUTHU, TURN RIGHT AT NQUTHU (R68), RIGHT INK, OFFLOAD, LOAD, AND RETURN ALONG THE FORWARD ROUTE IN REVERSE.
12.9	21004P21004Q0	0047605 - DUNDEE TO JOHANNESBURG:	
	JOHANNESBUR STREET, PROCI STREET, TURN INTO WANDERE FORWARD ROU ALTERNATIVE F N3 TOWARDS J PROCEED WITH COMMISSIONEFT TURN LEFT INT' REVERSE.	G, TURN RIGHT INTO M2, PROCEED WITH EED WITH END STREET OFFRAMP INTO AI LEFT INTO COMMISSIONER STREET (R24) IRS STREET, TURN LEFT INTO NOORD STI TIE IN REVERSE. ROUTE 2: FROM DUNDEE TAXI RANK PROC OHANNESBURG, FOLLOW N3 TO JOHANNI I SIEMERT ROAD, INTO END STREET, INTO R STREET (R24), TURN RIGHT INTO RISSIK O NOORD STREET (JOHANNESBURG RAIL	PROCEED AS PER ROUTE ABOVE UP TO N3 AT HEIDELBERG, FOLLOW N3 TO M2 OFFRAMP INTO SIEMERT ROAD (M31), PROCEED WITH SIEMERT ROAD, INTO END UDERSON STREET, PROCEED WITH ANDERSON STREET, TURN RIGHT INTO NUGGET , TURN RIGHT INTO RISSIK STREET (M9), TURN RIGHT INTO DE VILLIERS STREET, TURN LEFT XEET (JOHANNESBURG RAILWAY TAXI RANK), OFFLOAD, LOAD AND RETURN ALONG THE SEED AS PER ROUTE ABOVE UP TO N3 AT HEIDELBERG. AT HEIDELBERG TURN RIGHT INTO SBURG, TURN RIGHT INTO M2, PROCEED WITH M2 OFFRAMP INTO SIEMERT ROAD (M31), ANDERSON STREET, TURN RIGHT INTO NUGGET STREET, TURN RIGHT INTO STREET (M9), TURN RIGHT INTO DE VILLIERS STREET, TURN RIGHT INTO STREET (M9), TURN RIGHT INTO DE VILLIERS STREET, TURN LEFT WANDERERS STREET, WAY STATION TAXI RANK), OFFLOAD, LOAD AND RETURN ALONG FORWARD ROUTE
12.10	FROM DUNDEE PROCEED ALOI PROCEED ALOI PROCEED ALOI PROCEED ALOI PROCEED ALOI PROCEED TO C PIETERMARITZI RIGHT INTO JAE STREET TO CHI	NG VICTORIA STREET (R68), TURN RIGHT I NG R614, TURN LEFT INTO R602, FOLLOW NG R602, TURN LEFT INTO N11, FOLLOW N OLENSO, BYPASSING COLENSO, TURN LE	EET, PROCEED ALONG SMITH STREET, TURN RIGHT INTO VICTORIA STREET (R68), NTO KARL LANDMAN STREET, PROCEED ALONG KARL LANDMAN, TURN LEFT INTO R614, R602 TO WASBANK, FOLLOW R602 TO WESSESKEK, FOLLOW R602 TO ELANDSLAAGTE, 11 TO LADYSMITH, TURN LEFT INTO P32, TURN RIGHT INTO P325, PROCEED TO P544, FT INTO R103, PROCEED TO FRERE, TURN LEFT INTO N3, PROCEED WITH N3 TO YTOWN ROAD) INTO CHURCH STREET, TURN LEFT INTO MASUKWANA (EAST STREET), TURN INTO BOSHOFF STREET, TURN LEFT INTO PIET-MARITZ STREET, JURN LEFT INTO PINE
	JABU NDLOVU (TERMINAL NO1	LOOP) STREET, RIGHT INTO BOSHOFF ST (CHURCH / PINE) (KPC0031), AND RETURN	OWN ROAD) INTO CHURCH STREET, LEFT INTO MASUKWANA (EAST STREET), RIGHT INTO REET, LEFT INTO PIET- MARITZ STREET, LEFT INTO PINE STREET, TO CHURCH STREET I INTO CHURCH STREET, LEFT INTO WEST STREET, RIGHT INTO BERG STREET, RIGHT INTO ILD GREYTOWN ROAD AND PROCEED ALONG THE REMAINDER OF THE FORWARD ROUTE IN
12.11	2207BP2207BP0	0050962 - DUNDEE TO PEACEVALE/FORES	STDALE
	RIGHT INTO HA WITH HAJEE JA COMMERCIAL S	JEE JAMAL STREET, PROCEED ALONG HA MAL STREET INTO FORESTDALE, OFFLOA	EET, PROCEED ALONG SMITH STREET, TURN RIGHT INTO VICTORIA STREET (R68), TURN JEE JAMAL STREET, AND TURN RIGHT INTO PEACEVALE, OFFLOAD AND LOAD. PROCEED D, LOAD. FROM FORESTDALE TURN RIGHT INTO COMMERCIAL STREET, PROCEED ALONG PROCEED ALONG WILSON STREET, TURN RIGHT INTO VICTORIA STREET (R68), PROCEED XI RANK.
12.12	FROM DUNDEE INTO BROWNIN RIGHT INTO UN	G STREET, AND PROCEED ALONG BROWN ION STREET, PROCEED ALONG UNION ST	ESTDALE EET, PROCEED ALONG SMITH STREET, TURN LEFT INTO VICTORIA STREET (R68), TURN LEFT ING STREET STRAIGHT INTO MPATI ROAD, OFFLOAD, LOAD. FROM MPATI ROAD TURN REET, TURN LEFT INTO KARL LANDMAN STREET TO PICK N PAY CENTRE, OFFLOAD, LOAD. ITO BEACONSFIELD STREET TO SPAR, OFFLOAD, LOAD.
12.13	2207BP2207XJ1	0050582 - DUNDEE TO EMPANGENI	
	PROCEED ALON BABANANGO, F EMPANGENI (R	NG VICTORIA STREET (R68), FOLLOW R68/ OLLOW R68 UP TO R34, TURN RIGHT INTO	EET, PROCEED ALONG SMITH STREET, TURN RIGHT INTO VICTORIA STREET (R68), R33, TURN RIGHT INTO R68, FOLLOW R68 TO NQUTHU, PROCEED ALONG R68 TO R34, FOLLOW R34 TO MELMOTH, FOLLOW R34 TO NKWALENI, TURN LEFT TOWARDS I, STRAIGHT INTO MAIN ROAD, TURN RIGHT INTO WEIGHTMAN STREET TAXI RANK, UTE IN REVERSE.
	ALONG VICTOR (R34), INTO R66 FOLLOW R34 TO	IA STREET (R68), FOLLOW R68/R33 TO VR , AND PROCEED TO ULUNDI TAXI RANK, (D NKWALENI, TURN LEFT TOWARDS EMPA	EET, PROCEED ALONG SMITH STREET, TURN LEFT INTO VICTORIA STREET (R68), PROCEED YHEID, TURN RIGHT INTO VRYHEID BYPASS (R34) PROCEED ALONG R34 TOWARDS ULUNDI YFFLOAD ONLY. FROM ULUNDI TAXI RANK RETURN TO R34, FOLLOW R34 TO MELMOTH, NGENI (R34), PROCEED ALONG R34 TO EMPANGENI STRAIGHT INTO MAIN ROAD, TURN LOAD AND RETURN ALONG THE FORWARD ROUTE IN REVERSE.

-	24			
		transport		GAZETTE
		Department:		LGKZNG35-2023-NOV
		Transport		
	AURIALIUS SALIS	Province of KwaZulu-Natal		REGION: ALL
12.14	2202DH21004R1	0050923 - DUNDEE TO DURBAN ALTER	NATIVE ROUTE	
	MAIN ROAD (M3) MAIN ROAD M3: INTO J. S. MARV DUTCH ROAD (M4) (M4) TURN LEFT LOAD AND RETT ALTERNATIVE I FROM DUNDEE GREYTOWN RO ROAD (M31), PR STREET, TURN STAPPLETON R N3 OFFRAMP IN WITH ALCE STT OSBORNE STRE ROUTE IN REVE CONDITIONS/RE PERMITTED ON RETURN ROUTE	11), TURN RIGHT INTO MOODLE STREET 1, PROCEED WITH OLD MAIN ROAD, TUF VICK HIGHWAY (M13), PROCEED WITH J M13), PROCEED WITH OLD DUTCH ROAD INTO ALBERT STREET. THEN UMGENI JRN AS PER RETURN ROUTE BELOW AI ROUTE TAXI RANK FOLLOW THE SAME ROUTE ROEED TO NEW HANOVER, AND PROCE AD TO ONRAMP TO N3, PROCEED WITH COCEED WITH OLD MAIN ROAD (M31), PR RIGHT INTO OLD MAID ROAD (M31), PR RIGHT INTO OLD MAIN ROAD (M31), PR RIGHT INTO OLD MAIN ROAD (M31), PR RIGHT INTO OLD MAIN ROAD (M31), PR RIGHT INTO ALBERT STI SETT OOSBORNE TAXI RANK, OFFLOAD RESE. STRICTIONS NO PICKING UP OF PASSI THE RETURN JOURNEY BETWEEN DUN E FROM DURBAN TO DUNDEE FROM OS ET, CANONGATE ROAD, INTO THE WES	PINETOWN, AND OFFLOAD ONLY. PROCEED W RN RIGHT INTO STAPPLETON ROAD (M5) PROCE .S. MARWICK HIGHWAY (M13) ONRAMP, INTO N) STRAIGHT INTO ALICE STREET, OFFLOAD ONI ROAD, TURN LEFT INTO CRABBLE STREET, TUR ND THE REMAINDER OF THE FORWARD ROUTE UP TO POMEROY, PROCEED TO TUGELA FERR EED TO PIETERMARITZBURG, ENTERING ALONG N JRN RIGHT INTO MODDLE STREET PINETOWN, () COEED WITH OLD MAIN ROAD M31, TURN RIGHT INTO MODDLE STREET PINETOWN, () COEED WITH OLD MAIN ROAD M31, TURN RIGHT INTO LOM COM STRAIGHT INTO ALICE KEET, THEN INTO UMGENI ROAD, TURN LEFT IN) AND LOAD AND RETURN AS PER RETURN ROL ENGERS IS ALLOWED ON THE FORWARD JOURN	ED WITH STAPPLETON ROAD (M5), TURN LEFT I3, PROCEED WITH N3 OFFRAMP INTO OLD Y AT YMCA. PROCEED WITH ALICE STREET N LEFT INTO OSBORNE STREET, OFFLOAD AND IN REVERSE. Y, PROCEED TO KEATS DRIFT, PROCEED WITH NEW 3- OFF RAMP INTO M3, LEFT INTO OLD MAIN OFFLOAD ONLY. PROCEED WITH NOODLE INTO STAPPLETON ROAD (M5) PROCEED WITH VICK HIGHWAY (M13), INTO N3, PROCEED WITH VICK HIGHWAY (M13), INTO N3, PROCEED WITH VICK HIGHWAY (M13), INTO N3, PROCEED WITH VICK AND THE REMAINDER OF THE FORWARD TO CRABBLE STREET, TURN LEFT INTO JTE AND THE REMAINDER OF THE FORWARD VEY, NO SETTING DOWN OF PASSENGERS IS UE JOIN EPSON ROAD, UMGENI ROAD INTO
12.15		RSE. 10050946 - DUNDEE TO SIBONGILE TOW		
12.15	FROM DUNDEE VICTORIA STRE	TAXI RANK TURN RIGHT INTO SMITH ST	IREET, PROCEED ALONG SMITH STREET, PROC TREET, AND PROCEED ALONG CORNHILL STRE	EED ALONG SMITH STREET, TURN RIGHT INTO ET STRAIGHT INTO SIBONGILE. OFFLOAD, LOAD
12.16	2207BP2207BP0	0050947 - DUNDEE TO RORKE'S DRIFT	(VIA BON DOU/DE WAAL).	
	PROCEED ALON	NG VICTORIA STREET (R68), TURN LEFT	TREET, PROCEED ALONG SMITH STREET, TURN INTO WILSON STREET (R33), PROCEED ALONG ORKE DRIFT, SHIYANE MISSION, OFF LOAD, LO	I RIGHT INTO VICTORIA STREET (R68), WILSON STREET, FOLLOW R33, TURN LEFT AD AND RETURN ALONG THE FORWARD ROUTE
12.17	2207BP2207BP0	0050948 - DUNDEE TO WASBANK		
	ALONG VICTOR		, PROCEED ALONG SMITH STREET, TURN RIGH EED ALONG P33-2 TO WASBANK, PROCEED ALC IG THE FORWARD ROUTE IN REVERSE.	
12.18	2207BP2207BP0	0050950 - DUNDEE TO VRYHEID		
	WITH R68/33 BE RANK, OFFLOAD CRESCENT, TUI CRESCENT, PR	COMING R33, PROCEED WITH R33(P34- D ONLY. FROM VRYHEID TAXI RANK TUI RN LEFT INTO RAILWAY STATION TAXI F	RANK, AND OFFLOAD ONLY. FROM RAILWAY STA GHT INTO VRYHEID TAXI RANK, LOAD ONLY AN	I STREET, TURN RIGHT INTO VRYHEID TAXI NG CHURCH STREET STRAIGHT INTO STRETCH
12.19	2207BP2207BP0	0050960 - DUNDEE TO STRATHMORE P	ARK	
			IREET, PROCEED ALONG SMITH STREET, TURN D RETURN ALONG FORWARD ROUTE IN REVERS	
12.20	21004P2100F610	0047346 - DUNDEE TO NEWCASTLE		
	PROCEED ALON INTO R621 PRO TO NEWCASTLE	NG VICTORIA STREET (R68), TURN RIGH CEED ALONG R621 TO HATTINGSPRUIT E OFF RAMP, LEFT TO NEWCASTLE (AL	TREET, PROCEED ALONG SMITH STREET, TURN IT INTO KARL LANDMAN STREET, PROCEED ALC , FOLLOW R621 TO DANNHAUSER, FOLLOW R62 LEN STREET), PROCEED ALONG ALLEN STREET TO NEWCASTLE TAXI RANK, OFFLOAD, LOAD AN	DNG KARL LANDMAN, FOLLOW RÈ8 TÜRN RIGHT 21 TO N11, TURN RIGHT INTO N11, FOLLOW N11 1 TURN LEFT INTO TERMINUS STREET,



transport
Department:
Transport
Province of KwaZulu-Natal

GAZETTE LGKZNG35-2023-NOV

REGION: ALL

12.21 21004P21006800047601 - CONDITIONS/RESTRICTIONS

1. PASSENGERS MAY BE PICKED UP AND / OR SET DOWN ONLY DESIGNATED TAXI RANKS OR TAXI STOPS, WHICH SHALL EXCLUDE BUS STOPS.

2. ON THE INBOUND TRIP TO DURBAN, PIETERMARITZBURG, EMPANGENI, GERMISTON, VRYHEID, LADYSMITH, AND JOHANNESBURG NO PASSENGERS MAY BE PICKED UP ENROUTE FROM LEAVING THE MAGISTERIAL OF DUNDEE UNTIL REACHING THE DESTINATION RANK.

3. ON THE RETURN TRIP TO DUNDEE, NO PASSENGERS MAY BE SET DOWN UNTIL REACHING THE MAGISTERIAL DISTRICT OF DUNDEE.

4. ENTRY OR RANKING ON PRIVATE PROPERTY IS NOT PERMITTED WITHOUT THE WRITTEN PERMISSION OF THE LANDLORD, A COPY OF WHICH MUST BE SUPPLIED TO THE BOARD BEFORE UPLIFTING THE OPERATING LICENCE

5. WITHOUT HAVING ENTERED INTO AN AGREEMENT WITH THE OTHER OPERATORS ON A COMMON ROUTE, AS CONTEMPLATED BY SECTION 88 (2) (B) OF ACT 22 OF 2000, PICKING UP OR SETTING DOWN OF PASSENGERS ON SUCH ROUTE IS NOT PERMITTED. A COPY OF SUCH AGREEMENT MUST BE SUPPLIED TO THE BOARD.

6. AT RANKS, WHETHER ON-STREET OR OFF-STREET, ONLY THE TAXIS THAT CAN BE ACCOMMODATED IN THE DEMARCATED AREA MAY OCCUPY THE RANK, EXCESS VEHICLES MUST HOLD ELSEWHERE AT DESIGNATED HOLDING ARREARS.

7. RANK PERMITS OR LETTERS OF AUTHORITY MUST BE PRODUCED WHEN UPLIFTING, IN RESPECT OF ALL RANKS IN MUNICIPAL ARREARS, IN PARTICULAR MAJOR TOWNS AND CITIES AND IN PARTICULAR IN RESPECT OF INTER-PROVINCIAL DESTINATIONS.

8. THE VEHICLE MUST BE COVERED BY MOTOR VEHICLE INSURANCE AS WELL AS PERSONAL LIABILITY INSURANCE.

9. THE ALLOCATION OF ANY ROUTE OR PORTION OF HE ROUTE IS SUBJECT TO THE CONDITION THAT HAS BEEN APPROVED AND ALLOCATED IN GOOD FAITH AND SUCH ROUTE WILL BE INVALID SHOULD IT TRANSPIRE THAT THE ROUTE OR PORTION THEREOF WILL, OR HAS CAUSED CONFLICT DUE TO IT HAVING BEEN APPROVED BASED ON INCORRECT OR FALSE INFORMATION SUPPLIED TO THE BOARD, OR AS A RESULT OF AN ERROR. IN SUCH INSTANCE THE OPERATING LICENCE MUST BE RETURNED TO THE BOARD FOR CORRECTION.

		transport Department: Transport Province of KwaZulu-Natal		GAZETTE LGKZNG35-2023-NOV REGION: ALL
1)	Application Nur	nber: APP0165740	2)	Gazette Number: LGKZNG35-2023-NOV
3)	Applicant: BH N ID NO. 79092056 Association: NC	36082	4)	Applicant Address: HOUSE 2673 SWEETWATERS PIETERMARIRZBURG 3201
5)	I D NO . NOT APF		6)	Existing Licence Holder Address: NOT APPLICABLE
7)	Type of applicat	ion: NEW OPERATING LICENCE	8)	Operating Licence Number: NOTAVAILABLE
9)	Vehicle Type: M		10)	1 X 15 (SEATED) + 0 (STANDING)
11)	Region: UMGUN	IGUNDLOVU		
12.1	HOUSE NO.2673 I AM RESIDING J 06H00AM, I PICK I PICK UP 2 (TW SCHOLARS, DRI STILL ON THE S SWEETWATERS BACK TO MAIN I OFF BEGINS AT DRIVE AT ATHL(SCHOLARS PICI	: UP SCHOLARS FROM THEIR HOME'S AND DROP THE D) SCHOLARS AT MY GATE JOIN UNNAMED ROAD NE VE PASS MPUSHINI HALL TO SOIL CITY DRIVING ON AME ROAD NEXT TO SIYANDA HIGH SCHOOL, I PICK I MAIN ROAD TO GO TO MABANE NEXT TO NOBANDA ROAD, TO GO TO GOODWIN AVY HOUSE TO PICK UP 07H00 STARTING RUSSELS HIGH SCHOOL I DROP OF 0NE TO CARTER HIGH SCHOOL TO DROP OFF 8 (EIG)	ATD2214 ROAD MOFF AT DIFFE AR MPUMUZA C THE UNNAMED UP ANOTHER 2 PRIMARY SCHC 3 (THREE) SCHC 5 8 (EIGHT) SCI HT) SCHOLARS. THE SAME ROUT	TE AS DROP OFF BACK HOME, THE FINISH TIME OF DROPPING

		transport Department: Transport Province of KwaZulu-Natal		GAZETTE LGKZNG35-2023-NOV REGION: ALL
1)	Application Nur	nber: APP0165742	2)	Gazette Number: LGKZNG35-2023-NOV
3)	Applicant: BH N ID NO. 79092056 Association: NC	636082	4)	Applicant Address: HOUSE 2673 SWEETWATERS LOCATION PIETERMARITZBURG 3201
5)	Existing Licence ID NO. NOT APP	e Holder: NOT APPLICABLE 'LICABLE	6)	Existing Licence Holder Address: NOT APPLICABLE
7)	Type of applicat	ion: NEW OPERATING LICENCE	8)	Operating Licence Number: NOTAVAILABLE
9)	Vehicle Type: M	INIBUS	10)	1 X 15 (SEATED) + 0 (STANDING)
11)	Region: UMGUN	IGUNDLOVU		
12.1	HOUSE NO.2673 I AM RESIDING 06H00AM, I PICK I PICK UP 2 (TW SCHOLARS, DY STILL ON THE S SWEETWATERS BACK TO MAIN I DROP OFF BEG DROP 2 (TWO) 3 SCHOLARS DRI SCHOLARS PICI	LUP SCHOLARS FROM THEIR HOME'S AND DROP THEM O) SCHOLARS AT MY GATE JOIN UNNAMED ROAD NEAF VE PASS MPUSHINI HALL TO SOIL CITY DRIVING ON TH AME ROAD NEXT TO SIYANDA HIGH SCHOOL, I PICK UP MAIN ROAD TO GO TO MABANE NEXT TO NOBANDA PF GOAD, TO GO TO GOODWIN AVY HOUSE NO.I TO PICK U UNS AT 06H50 STARTING FROM GATEWAY CHRISTIAN S SCHOLARS AT STAFFORD ACADEMY, DRIVE DOWN TO F WE BACK TO CHOTA MOTALA ROAD TO FOREST HILL PF	TD2214 ROAE OFF AT DIFF R MPUMUZA (E UNNAMED ANOTHER 2 RIMARY SCHO P 3 (THREE) S CHOOL I DRC EAST STREET RIMARY SCHO E SAME ROU), IN THE MORNING FROM MONDAY TO FRIDAY STARTING AT ERENT SCHOOLS, EXCEPT WHEN IT IS SCHOOL HOLIDAYS. LINIC, DRIVE PASS WAWA STORE TO PICK UP 3 (THREE) ROAD NEXT TO MAJOZI STORE TO PICK UP 7 (SEVEN) SCHOLARS (TWO) SCHOLARS THEN I JOIN MHILLEMBANE ROAD TO JOIN DOL UNNAMED ROAD TO PICK UP 3 (THREE) SCHOLARS THEN SCHOLARS THEN BACK TO MAIN ROAD MBUBU ROAD TO TOWN PO FF 5 (FIVE) SCHOLARS DRIVE DOWN TO LANGALIBALELE TO AT PIETERMARITZ PRIMARY SCHOOL TO DROP OFF 3 (THREE) JOL TO DROP 8 (EIGHT) SCHOLARS.

and the

		transport Department: Transport Province of KwaZulu-Natal		GAZETTE LGKZNG35-2023-NOV REGION: ALL Gazette Number: LGKZNG35-2023-NOV			
1)			2)				
3)	Applicant: N GC ID NO. 79080350 Association: NC		4)	Applicant Address: 17 ROCKDALE CRESCENT MOUNTAIN RISE PIETERMARITZBURG 3201			
5)	Existing Licence ID NO. 47092457	e Holder: G GENGAN 147055	6)	Existing Licence Holder Address: 55 BRIXHAM ROAD ORIENT HEIGHTS KWAZULU-NATAL KWA-ZULU NATAL 3201			
7)	Type of applicat LICENCE	tion: DECEASED TRANSFER AND NEW OPERATING	8)	Operating Licence Number: LKNKZN0114493			
9) 11)	Vehicle Type: M Region: UMGUN		10)	1 X 12 (SEATED) + 0 (STANDING)			
12.1		0053107 - NORTHDALE NO.5 – NEWHOLME WAY TO FREEDO					
12.1							
		S/PLUTO (KPR0016) TO FREEDOM SQUARE TERMINAL NO2 -					
	FROM MARS, BO	DMBAY, NEWHOLME, BALHAMBRA, NAIDOO, CHOTA MOTALA	A (OLD C	GREYTOWN), CHURCH.			
	OUTBOUND: FR	EEDOM SQUARE TERMINAL NO2 – OFF CHURCH (KPC0001)	TO MAR	S/PLUTO (KPX0016)			
		FROM OLD MARKET, LANGALIBALELE (LONGMARKET), MURPH, CHURCH, BHAMBATHA (GREYTOWN), CHOTA MOTALA (OLD GREYTOWN), NADIOO, BALHAMBRA, NEWHOLME, BOMBAT, BOMBAY, MARS.					
	ALTERNATIVE R	ALTERNATIVE ROUTINGS.					
	OUTBOUND: A.	OUTBOUND: A. CHURCH, GREYTOWN, OLD GREYTOWN.					
	RESTRICTIONS.	RESTRICTIONS.					
	ONLY OFF-LOADING OF PASSENGERS IS PERMITTED ALONG GREYTOWN ROAD FROM MANCHERSTER ROAD TO OLD GREYTOWN ROAD AND IN OHRTMANN ROAD FROM MANNING AVENUE TO ECHO ROAD.						
	PLUTO: MARS- BAIJOC: ALLAN BANGALORE: B BEREA: BALHAI BOMBAY: KING BOSHOF: CHUR CYPRUS DECCAN: HELE EAST: CHURCH EAST: CHURCH EAST: LONGMA FAILWORTH FIRWOOD : CRE HELENA: DOGMA KINGSTON OLD GREYTOW! MAINING: EAST LONGMARKET: LUCIA: MARTHA LUCKNOW MAGPIE MAINING: EAST MARS MARTHA: LUC/I NUSFAIRO MINERVA: MARTHA UNSGRE: OLD 1 NAIDOO: KHAN NEWHOLME: BÓ	AAN -OLD GREYTOWN -TAURUS DALE : NAIDOO ALBAMBRA - STELLA MBRA - STELLA STON - NEWHOLME CH - LOOP NA - KINGSTON -LOOP RKET : CHURCH STA - SILVER AN SILVER ALE - OLD GREYTOWN N: MANCHESTER - LOOP -ORTHMANN MURPHY - EAST A - BOMBAY -ORTHMANN A - TULSHI THA - MARTHA GREYTOWN - TULSHI - OLD GREYTOWN SMAY SILVER N: KHAN - NAIDOO :MANCHESTER - NEW GREYTOWN					

		transport Department: Transport Province of KwaZulu-Natal		GAZETTE LGKZNG35-2023-NOV REGION: ALL	
1)	Application Nur	nber: APP0165806	2)	Gazette Number: LGKZNG35-2023-NOV	
3)	Applicant: D SE ID NO. 4511105 ⁷ Association: NC	118089	4)	Applicant Address: 24 KHAN RD ALLANDALE PIETERMARITZBURG 3201	
5)	Existing Licence ID NO. NOT APP	e Holder: NOT APPLICABLE PLICABLE	6)	Existing Licence Holder Address: NOT APPLICABLE	
7)	Type of applicat	tion: NEW OPERATING LICENCE	8)	Operating Licence Number: NOTAVAILABLE	
9) 11)	Vehicle Type: M Region: UMGUN		10)	1 X 13 (SEATED) + 0 (STANDING)	
12.1	KZPRERC2949371 - FROM NO.24 KHAN ROAD, NORTHDALE AT THE MAGISTRERIAL DISTRICT OF PIETERMARITZBURG TO PRE-ARRANGED PICK-UP POINTS AND FROM SUCH POINTS TO PRE-ARRANGED DESTINATIONS WITHIN THE PROVINCE OF KWAZULU NATAL AND RETURN.				

		transport Department: Transport Province of KwaZulu-Natal		GAZETTE LGKZNG35-2023-NOV REGION: ALL
1)	Application Nun	nber: APP0165807	2)	Gazette Number: LGKZNG35-2023-NOV
3)	Applicant: D SE ID NO. 45111051 Association: NC	18089	4)	Applicant Address: 24 KHAN RD ALLANDALE PMBURG 3201
5)	Existing Licence ID NO. NOT APP	• Holder: NOT APPLICABLE ·LICABLE	6)	Existing Licence Holder Address: NOT APPLICABLE
7)	Type of applicat	ion: NEW OPERATING LICENCE	8)	Operating Licence Number: NOTAVAILABLE
9)	Vehicle Type: M	INIBUS	10)	1 X 13 (SEATED) + 0 (STANDING)
11)	Region: UMGUN	IGUNDLOVU		
12.1		71 - FROM NO.24 KHAN ROAD, NORTHDALE AT TH OM SUCH POINTS TO PRE-ARRANGED DESTINAT		DISTRICT OF PIETERMARITZBURG TO PRE-ARRANGED PICK-UP PROVINCE OF KWAZULU NATAL AND RETURN.

		transport Department: Transport Province of KwaZulu-Natal		GAZETTE LGKZNG35-2023-NOV REGION: ALL
1)	Application Num	nber: APP0165688	2)	Gazette Number: LGKZNG35-2023-NOV
3)	Applicant: M SIM ID NO. 72110457 Association: NC	67080	4)	Applicant Address: P O BOX 105 MUDEN 3251
5)	Existing Licence ID NO. NOT APP	Holder: NOT APPLICABLE LICABLE	6)	Existing Licence Holder Address: NOT APPLICABLE
7)	Type of applicat	ion: NEW OPERATING LICENCE	8)	Operating Licence Number: NOTAVAILABLE
9)	Vehicle Type: M	INIBUS	10)	1 X 15 (SEATED) + 0 (STANDING)
11)	Region: UMGUN	IGUNDLOVU		
12.1	OPHATHE MISSI FROM HOME (OF L2515 AND HEAL PROCEED TO R: AND DROP OFF STREET AND TU THEN PROCEED SCHOLARS. SCHOLARS ARE	D TO KWAXIMBA GATE AND COLLECT 6 SCHOLARS TH 74 AND TRAVEL TO GREYTOWN. IN GREYTOWN, TURN 3 SCHOLARS, THEN PROCEED TO LITTLE ELEPHANT (IRN LEFT TO YORK STREET AND TURN RIGHT ON YOR ON YORK STREET TO KELLY STREET, TURN RIGHT O	FHEAD TO KW IEN PROCEED I LEFT TO VOC ON VOORTREK KK STREET ANI IN KERLLY STF ID THE SAME F	AMNGOMA GATE AND COLLECT 5 SCHOLARS, MAKE A U-TURN ON TO KWAMADLALA GATE AND COLLECT 4 SCHOLARS THEN RTREKKER STREET TO GREYTOWN JUNIOR PRIMARY SCHOOL (KER STREET AND DROP OFF 2 SCHOLARS, PROCEED TO BELL D DROP OFF 5 SCHOLARS AT GREYTOWN PRIMARY SCHOOL, EET TO GREYTOWN SECONDARY SCHOOL AND DROP OFF 5 ROUTE IS USED TO DROP THEM OFF AT THEIR RESPECTIVE DROP- ED IN PARAGRAPH 1.

2	transport Department: Transport Province of KwaZulu-Natal		GAZETTE LGKZNG35-2023-NOV REGION: ALL		
1)	Application Number: APP0166092	2)	Gazette Number: LGKZNG35-2023-NOV		
3)	Applicant: YJ SWAMINATHAN ID NO. 6206215145084 Association: NORTHERN SUBURBS TAXI ASSOCIATION	4)	Applicant Address: 53 LARKSPUR ROAD NORTHDALE PIETERMARITZBURG KWAZULU NATAL		
			3201		
5)	Existing Licence Holder: NOT APPLICABLE ID NO. NOT APPLICABLE	6)	Existing Licence Holder Address: NOT APPLICABLE		
7)	Type of application: NEW OPERATING LICENCE	8)	Operating Licence Number: LGKZN0403002244		
9) 11)	Vehicle Type: MINIBUS Region: UMGUNGUNDLOVU	10)	1 X 15 (SEATED) + 0 (STANDING)		
11)		M SOLIARE TEE			
	INBOUND: BOMBAY / REGINA TERMINUS – IN BOMBAY (KPR0004) TO FREEDOM SQUARE TERMINAL NO- CHURCH (KPC0001).				
	FROM BOMBAY, REGINA, SPRINGVALE, BOMBAY, CHOTA MOTALA (OLD GREYTOWN), BHAMBAHTHA (GREYTOWN), CHURCH.				
	OUTBOUND: FREEDOM SQUARE TERMINAL NO. OFF CHURCH (KPC0001) TO BOMBAY / REGINA TERMINUS - IN BOMBAY (KPC0001).				
	FROM OLD MARKET, LANGALIBALELE (LONGMARKET), MURPHY, CHURCH, BOMBAY, SPRINGVALE, REGINA, BOMBAY.				
	ALTERNATIVE ROUTING.				
	OUTBOUND: A. CHURCH, GREYTOWN, OLD GREYTOWN, BOMBAY, SPRINGVALE, REGINA, BOMBAY.				
	RESTRICTIONS.				
	ONLY OFF-LOADING OF PASSENGERS IS PERMITTED ALONG GREY ORHRTMANN ROAD FROM MANNING AVENUE TO ECHO ROAD. SECONDARY ROUTES: ALLANDALE : KHAN – OLD GREYTOWN AMDD : KARACHI – OLD GREYTOWN ARTHUR BAIJOO : ALLANDALE – NAIDOO BOMBAY : BOMBAY/REGINA TERMINUS – SPRINGVALE BOSHOFF : CHURCH – LOOP BUTTERFLY DECCAN : DEHLI – OLD GREYTOWN DEHLI EAST : CHURCH – LOOP FAILSWORTH GINGER : OLD GREYTOWN – MANCHESTER KARACHI KHAN : ALLANDALE _ OLD GREYTOWN KITTY BOYD LONGMARKET : EAST – MURPHY LOOP: BOSHOP -EAST MANCHESTER MANNING : BOSHOP – OHRTMAN	TOWN ROAD FF	ROM MANCHESTER ROAD TO OLD GREYTOWN ROAD, AND IN		

2		transport Department: Transport Province of KwaZulu-Natal		GAZETTE LGKZNG35-2023-NOV REGION: ALL	
1)	Application Nun	nber: APP0165952	2)	Gazette Number: LGKZNG35-2023-NOV	
3)	Applicant: SB Z ID NO. 64042355 Association: NC	98081	4)	Applicant Address: SMERO 480306 EDENDALE 3201	
5)	Existing Licence ID NO. NOT APP	e Holder: NOT APPLICABLE LICABLE	6)	Existing Licence Holder Address: NOT APPLICABLE	
7)	Type of applicat	ion: NEW OPERATING LICENCE	8)	Operating Licence Number: NOTAVAILABLE	
9)	Vehicle Type: M	INIBUS	10)	1 X 15 (SEATED) + 0 (STANDING)	
11)	Region: UMGUN	IGUNDLOVU			
12.1	1 KZPRERC2949616 - SCHOLARS AND THEIR PERSONAL EFFECTS: HOUSE NO.480306 SMERO LOCATION TO FOREST HILL PRIMARY SCHOOL FROM HOUSE NO.480306 SMERO LOCATION AT 6H00 I TAKE RIGHT TURN TO WATER WORKS ROAD I PICK 1 CHILD IN HOUSE NO.480356 AND CONTINUE STRAIGHT TO HOUSE NO.48029 TO PICK 2 CHILDREN AND AGAIN DRIVE STRAIGHT HOUSE NO.480 546 AND PICK 1 CHILD. I PICK 1 CHILD IN HOUSE NO.480262. DRIVE STRAIGHT TO HOUSE NO.480 838 TAKE 1 CHILD. CONTINUE TO HOUSE NO.480 542 AND PICK 1 CHILD. I PICK 1 CHILD IN HOUSE NO.480 542 AND PICK 1 CHILD, PICK 1 CHILD IN HOUSE NO.480 428, THEN TURN LEFT AND CROSS BOKERNEN ROAD STRAIGHT TO M7 EDENDALE ROAD STRAIGHT TO MOSES MABHIDA ROAD, THEN TURN RIGHT TO PINE STREET DOWN AND TURN LEFT INTO GREYLING STREET DOWN AND CROSS CHAPEL STREET TAND CROSS COMMERCIAL STREET DOWN TO BOSHOFF STREET AND CROSS PIETER STREET TO CHUP S CHILDREN IN ALSTON PRIMARY SCHOOL AND TURN LEFT TO BOOM STREET AND CROSS PIETERMARTZ STREET TO CHURCH STREET TAKE LEFT STRAIGHT TO JOIN THE CHOTA MOTALA STRAIGHT TO FOREST HILL PRIMARY SCHOOL TO DROP ANOTHER 5 CHILDREN TO JOIN THE CHOTA MOTALA STRAIGHT TO FOREST HILL PRIMARY SCHOOL TO DROP ANOTHER 5 CHILDREN TO JOIN THE CHOTA MOTALA STRAIGHT TO FOREST HILL PRIMARY SCHOOL TO DROP ANOTHER 5 CHILDREN TO JOIN THE CHOTA MOTALA STRAIGHT TO FOREST HILL PRIMARY SCHOOL TO DROP ANOTHER 5 CHILDREN TO JOIN THE CHOTA MOTALA STRAIGHT TO FOREST HILL PRIMARY SCHOOL TO DROP ANOTHER 5 CHILDREN TO JOIN THE CHOTA MOTALA STRAIGHT TO FOREST HILL PRIMARY SCHOOL TO DROP ANOTHER 5 CHILDREN AND JOIN THE CHOTA MOTALA STRAIGHT TO FOREST HILL PRIMARY SCHOOL TO DROP ANOTHER 5 INISHING AT 07:30AM. IN THE AFTERNOON I USE THE SAME ROUTE TO PICK THE CHILDREN AND DRIVE THEM TO THEIR HOMES.				

	transport Department: Transport Province of KwaZulu-Natal		GAZETTE LGKZNG35-2023-NOV REGION: ALL		
1)	Application Number: APP0166009	2)	Gazette Number: LGKZNG35-2023-NOV		
3)	Applicant: NR DUMAKUDE ID NO. 5704220770087 Association: NOT AVAILABLE	4)	Applicant Address: P O BOX 178 BULWER 3244		
5)	Existing Licence Holder: NOT APPLICABLE ID NO. NOT APPLICABLE	6)	Existing Licence Holder Address: NOT APPLICABLE		
7)	Type of application: NEW OPERATING LICENCE	8)	Operating Licence Number: NOTAVAILABLE		
9)	Vehicle Type: MINIBUS	10)	1 X 15 (SEATED) + 0 (STANDING)		
11)	Region: UMGUNGUNDLOVU				
12.1	KZPRERC2949518 - SCHOLARS AND THEIR PERSONAL EFFECTS: DUMAKUDE RESIDENCE TO ENKUMBA PRIMARY SCHOOL THE VEHICLE START AT HOME DUMAKUDE RESIDENCE AND PICK UP TWO LEARNERS NEAR HLANGANANI MAGISTRATE COURT AND TURN LEFT AND PROCEED AND TURN RIGHT TO JOIN DL213 AND PROCEED AND TURN LEFT TO IOIN DL21-G MKHOHLWA ROAD AND PROCEED TO DIPHI; I AND PICK UP ONE LEARNER, AND PROCEED TO PLAY GROUND AND PICK UP ONE LEARNER AND PROCEED TO MKHOHLWA STORE AND PICK UP FOUR LEARNERS AND PROCEED STRAIGHT AND PICK UP VIE LEARNERS AT ESIHLAHLENI AND PROCEED TO MKHOHLWA STORE AND PICK UP ONE LEARNER AND PROCEED STRAIGHT AND TURN RIGHT TO JOIN R617 AND PROCEED TO KWAMDAYANE TO PICK ONE LEARNER AND PICK UP ONE LEARNER AND PROCEED STRAIGHT AND TURN RIGHT TO JOIN R617 AND PROCEED TO KWAMDAYANE TO PICK ONE LEARNER AND TURN BACK STRAIGHT TO ENKUMBA PRIMARY SCHOOL BEFORE THE SECOND TURN RIGHT AND DROP ALL LEARNERS AND WAIT FOR THE SCHOOL TO DEPARTURE. USE THE SAME ROUTE IN THE AFTERNOON TO PICK UP AND DROP THE LEARNERS AND WAIT FOR THE SOLHOOL TO DEPARTURE. USE THE SAME ROUTE IN THE AFTERNOON TO PICK UP AND DROP THE LEARNERS AND WAIT FOR THE SOLHOL TO				

		transport Department: Transport Province of KwaZulu-Natal		GAZETTE LGKZNG35-2023-NOV REGION: ALL
1)	Application Num	ber: APP0166047	2)	Gazette Number: LGKZNG35-2023-NOV
3)	Applicant: DS SH ID NO. 71080606 Association: NO	64087	4)	Applicant Address: P O BOX 211 DONNYBROOK 3237
5)	Existing Licence ID NO. NOT APPI	Holder: NOT APPLICABLE LICABLE	6)	Existing Licence Holder Address: NOT APPLICABLE
7)	Type of applicati	on: NEW OPERATING LICENCE	8)	Operating Licence Number: NOTAVAILABLE
9) 11)	Vehicle Type: MI Region: UMGUN		10)	1 X 15 (SEATED) + 0 (STANDING)
12.1	KZPRERC2949469 - SCHOLARS AND THEIR PERSONAL EFFECTS: SHELEMBE RESIDENCE, MATENDENI LOCATION TO BLESSED LUANDA PRIMARY SCHOOL BEGIN FROM SHELEMBE RESIDENCE FROM MATENDENI LOCATION, JOIN 20087 TO PICK UP 5 LEARNERS AT KHANYILE RESIDENCE AND CONTINUE STRAIGHT TO ZWANE RESIDENCE AND CONTINUE STRAIGHT TO JOIN R612 AND CONTINUE STRATGHTT O KHUBONI RESIDENCE AND PICK UP 5 LEARNERS THEN STRAIGHT TO BLESSED LUANDA PRIMARY SCHOOL AND DROP OFF ALL LEARNERS AND WAIT FOR THE SCHOOL TO DEPART AND THE VEHICLE USES THE SAME ROUTE IN THE AFTERNOON BACK HOME.			

		transport Department: Transport Province of KwaZulu-Natal		GAZETTE LGKZNG35-2023-NOV REGION: ALL
1)	Application Nun	nber: APP0165406	2)	Gazette Number: LGKZNG35-2023-NOV
3)	Applicant: PR T ID NO. 83012955 Association: NC	534089	4)	Applicant Address: P O BOX 414 RICHMOND 3780
5)	Existing Licence ID NO. NOT APF	e Holder: NOT APPLICABLE ² LICABLE	6)	Existing Licence Holder Address: NOT APPLICABLE
7)	Type of applicat	tion: NEW OPERATING LICENCE	8)	Operating Licence Number: NOTAVAILABLE
9)	Vehicle Type: M	INIBUS	10)	1 X 15 (SEATED) + 0 (STANDING)
11)	Region: UMGUN	IGUNDLOVU		
12.1	64 ILLOVO DRIV I AM STAYING A PASSAGES. I DF NO.15 MY NEXT STREET (RICHM LEFT TO VICTOF CHURCH STREE STREET MAKING	RIVE DOWN BY ILLOVO DRIVE AND MY FIRST PICH PICK UP IS AT RUSSEL STREET HOUSE NO.74, IT IOND COMBINED SCHOOL) MY SECOND DROP OF RIA STREET PROCCEDING TO RICHLEA PRIMARY ET STARTING A PICK UP AT HOUSE NO.24, NO.32, 3 A PICK UP AT HOUSE NO.18, NO.13 AND NO.12, AT 12HOO I START PICKING UP AT RICHMOND P	CK UP SCHOLARS K UP IS AT HOUSE I THEN TURN RIGHT FF IS AT 70 ALBERT SCHOOL, I TURN L NO.39 AND HOUSE I THEN DO A DROP	AT 06HOO AT THESE FOLLOWING ROADS, STREETS AND NO.10, I THEREFORE TURN RIGHT TO LAWPORT STREET HOUSE TO SHEPSTONE STREET, MY FIRST DROP OFF POINT IS AT CHILLY STREET (BERNARD MIZEKI PRIMARY SCHOOL). I THEAFTER TURN EFT INTO CATIMPBLL STREET THEN TURN LEFT TOWARDS NO.44, I THEN TURN LEFT PROCCEDING DOWN TO PRINCESS OFF AT RICHMOND PRIMARY SCHOOL THEN PROCEED TO MY IND FOLLOW THE SAME ROUTE THAT I USED IN THE MORNING TO

	transport Department: Transport Province of KwaZulu-Natal		GAZETTE LGKZNG35-2023-NOV REGION: ALL
1)	Application Number: APP0165464	2)	Gazette Number: LGKZNG35-2023-NOV
3)	Applicant: LD JILI ID NO. 7202165424081 Association: NOT AVAILABLE	4)	Applicant Address: PRIVATE BAG X 2 PIETERMARITZBURG 3209
5)	Existing Licence Holder: NOT APPLICABLE ID NO. NOT APPLICABLE	6)	Existing Licence Holder Address: NOT APPLICABLE
7)	Type of application: NEW OPERATING LICENCE	8)	Operating Licence Number: NOTAVAILABLE
9)	Vehicle Type: MINIBUS	10)	1 X 15 (SEATED) + 0 (STANDING)
11)	Region: UMGUNGUNDLOVU		
12.1	KZPRERC294881 - SCHOLARS AND THEIR PERSONAL EFFECTS: 060535 MBIZANE ROAD TO UNION PARK PRIMARY SCHOOL I LEAVE MY HOUSE AT 05:30AM. ITRAVEL ON D2344 MBUZEMHLOPHE R OWNER OF THE SECURITY COMPANY, I TAKE LEFT TO ENTER UMPHAQ TO THE HOUSE NUMBER 060308 MBAMBO'S FAMILY AT 5:40, THAT IS W HOUSE NUMBERS OF THE KIDS NO.060256, NO.060257 NEAR MBAMBO. HOLD THEM WITH THEIR HANDS JOINED TOGETHER, GO BACK TO THE WYSELF TO MAKE SURE THAT IT IS LOCKED, AT ABOUT 5:45 I START TH UMBUZEMHLOPHE ROAD TO 800METER I USE TO STOP NEXT TO NGUB, CARRY ON WITH D2314 UMBUZEMHLOPHE ROAD TO JOIN EDENDALE R DOWN TO JOIN CHOTA MOTALA, CHOTA MOTALA LEADS ME TO NORTH ROYSTON ROAD TO DROP SOME OF THE CHILDREN AT MOUNTAIN RIS PASSING MC DONALDS TO THE ROBOT I TURN LEFT USING MYSORE R ANOTHER ONE AT GREEN HILL PRIMARY SCHOOL GO STRAIGHT WITH WITH DECCAN ROAD STRAIGHT TURN WITH OLYMPIA WAY STRAIGHT T PLACE DORP THE LEARNER AT UNION PARK PRIMARY SCHOOL GO ST	ALALA ROA HERE I STAF I STOP THE CAR. I OPEN IE CAR TURI ANE'S HOUS OAD WHICH WAY MALL I E PRIMARY, JAD UP UNT GANDHI ROJ O REGINA F RAIGHT TUF	D PASSAGE BETWEEN THE COMMUNITY HOUSES TO STOP NEXT RT COLLECTING SOME OF THE 3 CHILDREN, THESE ARE THE CAR, SWITCH IT OFF AND JUMP TO MEET THE CHILDREN THEN I NTHE DOOR FOR THEM TO LET THEM IN. I CLOSED THE DOOR NING BACK TO JOIN WITH UMPHAOALALA ROAD TO JOIN SE NO.060263, NO.060269, NO.060270 AFTER COLLECTING THEM, I I TAKES ME TO TOWN TO JOIN LONG MARKET ROAD AND GO SEFORE NORTHWAY MALL AT THE ROBOT, I TURN RIGHT TO AFTER THAT I TURN BACK TO CHOTA MOTALA ROAD, I DRIVE TI, THE CROSS ROAD, I TURN RIGHT WITH GANDHI ROAD TO DROP AD, TURN RIGHT WITH BALHAMBRA WAY GO STRAIGHT TURN LEFT ROAD TURN RIGHT WITH KHAN ROAD, TURN LEFT WITH UNION NI LEFT SPRINGVALE ROAD TURN RIGHT WITH BOMBAY ROAD GO

		transport Department: Transport Province of KwaZulu-Natal		GAZETTE LGKZNG35-2023-NOV REGION: ALL
1)	Application Nun	nber: APP0165479	2)	Gazette Number: LGKZNG35-2023-NOV
3)	Applicant: BO C ID NO. 65111155 Association: NC	598088	4)	Applicant Address: D58 MNGADI ROAD ASHDOWN PIETERMARITZBURG 3201
5)	Existing Licence ID NO. NOT APP	9 Holder: NOT APPLICABLE PLICABLE	6)	Existing Licence Holder Address: NOT APPLICABLE
7)	Type of applicat	ion: NEW OPERATING LICENCE	8)	Operating Licence Number: NOTAVAILABLE
9)	Vehicle Type: M	INIBUS	10)	1 X 15 (SEATED) + 0 (STANDING)
11)	Region: UMGUN	IGUNDLOVU		
12.1	HOUSE D58 MM TRIP STARTS-A' PHIKA ROAD TO ROAD TO JOIN N CHILDREN AT H MSIMBITHI ROAI PASS THROUGH CHILD ON HOUS TAKING SUTHEF PRIMARY SCHO TAKE RETIEF ST RETIEF STREET ON MY RIGHT TI NORTHERN PAF AT 14H00PM I BI HAVE USED IN T	PICK UP ONE CHILD AT HOUSE T-20, GO TO JOIN MA ASOMI ROAD TURN LEFT TO JOIN LEMBETHE ROAD. OUSE N-14, GO BACK TO LEMBETHE ROAD, DOWN TO D, TO HOUSE ZF-25 PICK UP TWO CHILDREN, BACK T TO JOIN DABULAMMAXI ROAD TO PICK UP TWO CHII SE ZK-10, MORE TO THE ABOVE, ONCE COLLECTED A ULAND ROAD TO JOIN MOSES MABHIDA ROAD TO TO UD ROPPING OFF CHILDREN BY THE GATE, FROM T (REET ON MY LEFT THEN BOOM STREET, ON MY RIG ON MY RIGHT THEN TURN RIGHT AGAIN TO ALSTON HEN VICTORIA STREET, NEXT TRAFFIC LIGHTS TURN KK PRIMARY SCHOOL DROPPIG OFF CHILDREN UP COIN CONS THE CTING THE CHILDREN DE TOLOREN.	JOLA ROAD PIG THE JOURNEY (O PASS THE BR O DR DUBE RO LOREN AT HOU LL THE CHILDR WN. THERE AFT 'HERE TURN LE HT BURGER ST PRIMARY SCH' I RIGHT THEN S	P 3 CHILDREN AT HOUSE D54 MNGADI ROAD, TURN BACK TO JOIN CX UP ONE CHILD AT HOUSE S-13, GO BACK THROUGH MNGADI CONTINUES AND TURN LEFT TO JOIN NABA ROAD PICK UP TWO IDGE JOINING DR DUDE ROAD, AND TURN RIGHT TO JOIN AD, PASS THE BRIDGE AGAIN TURN LEFT TO JOIN MOFOLO ROAD SE A-88, AND TURN LEFT TO JOIN THUSI ROAD PICK UP ONE EN I GO JOIN MKHIZE HILL STREET TO PASS UMSUNDUZI BRIDGE IFER TURN RIGHT JOINING PRINCE ALFRED STREET TO GETWAY FT JOINING WEST STREET THEN LANGALIBALELE STREET TO REET PRIMARY SCHOOL LEAVING CHILDREN, THEN BACK TO OOL LEAVING CHILDREN BY THE GATE, BACK TO RETEF STREET TRAIGHT TO 25 ALLEN HIRST DRIVE WHERE OUR LAST SCHOOL M BACK TO THEIR HOMESTEAD USING THE SAME ROUTE AS I E ONE BY ONE AND FINISH MY WORK BY 16H00PM AFTER ALL

	transport Department: Transport Province of KwaZulu-Natal		GAZETTE LGKZNG35-2023-NOV REGION: ALL
1)	Application Number: APP0165507	2)	Gazette Number: LGKZNG35-2023-NOV
3)	Applicant: PS MKHIZE ID NO. 9205135859086 Association: NOT AVAILABLE	4)	Applicant Address: SLAHLA LOCATION RICHMOND 3780
5)	Existing Licence Holder: NOT APPLICABLE ID NO. NOT APPLICABLE	6)	Existing Licence Holder Address: NOT APPLICABLE
7)	Type of application: NEW OPERATING LICENCE	8)	Operating Licence Number: NOTAVAILABLE
9)	Vehicle Type: MINIBUS	10)	1 X 15 (SEATED) + 0 (STANDING)
11)	Region: UMGUNGUNDLOVU		
12.1	KZPRERC2948783 - SCHOLARS AND THEIR PERSONAL EFFECTS: HOUSE NO.894 WARD 2, SLAHLA AREA TO RICHMOND COMBINED SCHO I RESIDE AT HOUSE NO.894 IN WARD 2 SLAHLA AREA. MY WORK START PICK UP IS AT HOUSE NO.5054, NO.5055, NO.5056 AND NO. 5057 THEN T DRIVE STRAIGHT TO HOUSE NO.5051 AND NO.50562 THEN DRIVE STR SHORT LEFT AT EZIGXOBENI PASSAGE THEN I DRIVE BACK TO SLAHLA FROM THERE I DRIVE STRAIGHT TO KWAMLAMULI PRIMARY SCHOOL TI JUNCTION AND TO SIYATHUTHUKA SECTION AND MAKE A STOP AT HOU TURN LEFT AT CAMPBELL STREET TILL I REACH HARDING STREET TO D	TS AT 06:00A TAKE A LEFT AIGHT TO HO MAIN ROAD O DROP FEV USE NO.30, N	FROM KWAMQONGQOTHWA PASSAGE TO SLAHLA MAIN ROAD, JUSE NO.8091, NO.8093, NO.9094, NO.715, NO.726, NO.801 USING A AND GO STRAIGHT TO HOUSE NO.50542 AND NO.50633 AND V SCHOLARS AND CONTINUE TO DRIVE STRAIGHT TOWARDS NO.90, NO.80 THEN DRIVE STRAIGHT TO RICHMOND ROAD AND

		transport Department: Transport Province of KwaZulu-Natal		GAZETTE LGKZNG35-2023-NOV REGION: ALL
1)	Application Num	ber: APP0165532	2)	Gazette Number: LGKZNG35-2023-NOV
3)	Applicant: SS M ID NO. 02040751 Association: NO	61081	4)	Applicant Address: 1132 NXELE STREET SOBANTU PIETERMARITZBURG 3201
5)	Existing Licence ID NO. NOT APP	Holder: NOT APPLICABLE LICABLE	6)	Existing Licence Holder Address: NOT APPLICABLE
7)	Type of applicati	on: NEW OPERATING LICENCE	8)	Operating Licence Number: NOTAVAILABLE
9)	Vehicle Type: MI	NIBUS	10)	1 X 15 (SEATED) + 0 (STANDING)
11)	Region: UMGUN	GUNDLOVU		
12.1	HOUSE NO.1132 THE VEHICLE ST UP 1 LEARNERS PROCEED STRAI PROCEED STRAI ABANGQONGQO MINERALS TECH WOODHOUSE RC ALEXANDRA HIG THE CROSS ROA MARITZBURG CH- JOIN JOHN BARK LEFT TO JOIN RII PROCEED STRAI	PROCEED STRAIGHT AND TURN LEFT TO JOIN DEFILE : GHT AT T-JUNCTION TURN LEFT TO JOIN ZENZELI STRE GHT TO HOUSE NO. 1160 AND PICK UP 2 LEARNERS PR ZI BUSINESS SOLUTION PROCEED STRAIGHT AT THE C NOLOGIES S (PTY) LTD PROCEED AND TURN LEFT TO DAD PROCEED PASS VILLAGE SUPERETTE PROCEED ST H SCHOOL AND DROP OFF 5 LEARNERS PROCEED STR JOS TURN LEFT TO JOIN TOPHAM ROAD PROCEED STR IRISTIAN SCHOOL AND DROP OFF 1 LEARNERS MAKE A ER ROAD PROCEED STRAIGHT AT JJUNCTION TURN F CHIE ROAD PROCEED STRAIGHT PASS RETRO TO JOIN	STREET PROCE DET PROCE CROSS ROAL D JOIN WOO TRAIGHT AND AIGHT TURN AIGHT TURN U-TURN TC RIGHT TO JC WASHINGT PROCEED	STURN RIGHT PROCEED STRAIGHT TO HOUSE NO.1139 AND PICK COEED STRAIGHT TO HOUSE NO.1145 AND PICK UP 1 LEARNER ED STRAIGHT TO HOUSE NO.1151 AND PICK UP 1 LEARNER AIGHT AND JOIN F J SITHOLE STREET PROCEED STRAIGHT PASS DHOUSE ROAD PROCEED STRAIGHT MOT URN RIGHT STILL ON ND JOIN ALAN PATON AVENUE PROCEED STRAIGHT MILL I REACH TURN RIGHT TO JOIN COLLEGE ROAD PROCEED STRAIGHT AT URN RIGHT TO JOIN COLLEGE ROAD PROCEED STRAIGHT AT A RIGHT TO JOIN UNAMED ROAD PROCEED STRAIGHT AT ON ALEXANDRA ROAD PROCEED STRAIGHT AT IN ALEXANDRA ROAD PROCEED STRAIGHT AT THE ROBOTS TURN ON ROAD PROCEED AND TURN LEFT TO JOIN PILOT ROAD TILL I REACH PETER PAN SCHOOL AND DROP OFF 1 LEARNER. IME ROUTE TO DROP THEM OFF AT THEIR HOMES.

		transport Department: Transport Province of KwaZulu-Natal		GAZETTE LGKZNG35-2023-NOV REGION: ALL
1)	Application Nun	nber: APP0161477	2)	Gazette Number: LGKZNG35-2023-NOV
3)	Applicant: NT G		4)	Applicant Address:
		ANSKOP TAXI ASSOCIATION		P O BOX 134 KRANSKOP 3268
5)	Existing Licence ID NO. NOT APF	e Holder: NOT APPLICABLE PLICABLE	6)	Existing Licence Holder Address: NOT APPLICABLE
7)	Type of applicat	ion: ADD AUTHORISATIONS/ROUTES	8)	Operating Licence Number: LGKZN0403003397
9)	Vehicle Type: M	INIBUS	10)	1 X 15 (SEATED) + 0 (STANDING)
11)	Region: UMGUN	IGUNDLOVU		
12.1	2202C722068T10	0054174 - KRANSKOP TO PIETERMARITZBURG AND	RETURN	
	R33 TO LEFT MI		TZBURG ON R33 F	ROM MAIN ROAD TURN RIGHT R74 AND THEN TURN LEFT AHERNS ROAD, PICK AND DROP NEW HANOVER, MPOLWENI UNTIL O MASUKWANA TAXI ASSOCIATION AND RETURN.
12.2	2207KA1205GJ1	0054181 - KRANSKOP TO JOHANNESBURG AND RE	TURN.	
	WEENEN, JOIN			D STRAIGHT TO R74 TURN RIGHT AT R74 PASS GREYTOWN TO 1 JOIN JOE SLOVO STREET TO ANDERSON STREET AND THEN TO
12.3	2207KA2207KA0	0054180 - KRANSKOP TO NDONDONDWANE AND R	ETURN	
		DP TAXI RANK TURN RIGHT ALWYN STREET AND TI E TAXI RANK USING D881 AND RETURN - PICK ANE		AD , TAKE LEFT FROM ALWYN AND PASS NTUNJAMBILI TO
12.4	2207KA2206WA1	0054166 - FROM KRANSKOP TO MANDINI AND RET	URN	
		OP TAXI RANK TO ALWYN STREET FROM ALWYN S 22 TOP P415 AND TURN RIGHT TO P459 AND LEFT N		IT TO MAIN TURN ELFT KWAJIM R74 TIO P110 AND TURN LEFT IK AND RETURN.

		transport Department: Transport Province of KwaZulu-Natal		GAZETTE LGKZNG35-2023-NOV REGION: ALL
	Annelia stiene Norm			
1) 3)	Applicant: DN M ID NO. 6406250		2) 4)	Gazette Number: LGKZNG35-2023-NOV Applicant Address: PO BOX 10043 MERRIVALE
5)	Existing Licenc ID NO. NOT APP	e Holder: NOT APPLICABLE °LICABLE	6)	3291 Existing Licence Holder Address: NOT APPLICABLE
7) 9)	Vehicle Type: M		8) 10)	Operating Licence Number: NOTAVAILABLE 1 X 15 (SEATED) + 0 (STANDING)
11)	Region: UMGUN			
12.1	FROM MPOPHO			INTO (R617) BOSTON ROAD AND THEN PROCEED TILL TURN (2) TO MASUKWANE TAXI RANK IN PIETERMARITZBURG.
	TILL HOWICK AN ROUTE BACK TO	ND UNDERBERG OFF RAMP, AT THE STOP SIGN, TURN LE DIMPOPHOMENI.	EFT INTO (R	EFT TO JOIN (N3) FREEWAY (WEST BOUND) AND THEN PROCEED R617) BOSTON ROAD AND THEN OPERATE AS PER FORWARD
	BOSHOFF STRE CHARGE, BUT F	ET, ONLY PICK UP MPOPHOMENI AND INTENDED PASSE ASSENGERS TO BE DROPPED OFF ALONG THE ROUTE,	NGERS ON	N ROAD AND CHURCH STREET, BUT AT SELGRO CENTRE ALONG ILY AND CONVEY THEM TO MASUKWANE TAXI RANK FREE OF HE TAXI STOPS DESIGNATED BY THE MUNICIPALITY.
12.2	22068A22068300	0051236 - HOWICK TO MPOPHOMENI		
	PASS THE FOLL ROAD, TURN RI STORES, TUMB CHRIS HANI HIG PASS MPOPHOI	OWING LOCATIONS SARMCOL, MIDLANDS HOSPITAL (EI GHT AT TRAFFIC LIGHTS AT MERRIVALE SHELL SERVICE LE ROAD, EMAKANINI, N.P.B. AND THEN TURN RIGHT INT HWAY THEN TURN LEFT INTO MHLONGO ROAD AT ST. A	NKAMBINI), STATION, O MANDEL/ NNE TRANS PASS TRA	VARD STREET, TURN RIGHT INTO R103 MAIN STREET AND THEN , GREENFIELD, ESOKENI AND THEN PROCEED INTO ZEEDERBERG TURN RIGHT INTO R617 BOSTON ROAD AND THEN PASS SATAN A HIGHWAY, TURN RIGHT INTO TAMBO ROAD, TURN LEFT INTO SITS TAXI RANK, TURN RIGHT INTO MANDELA HIGHWAY THEN INSITS TAXI RANK AT ANGLICAN CHURCH THEN PROCEED TO
	RANK AND EMH THEN TURN LEF STREET AND TH LEFT INTO GRE INTO MARE STR	LANGENI THEN TURN RIGHT INTO (R617) BOSTON ROAD T INTO MORLING STREET, TURN RIGHT INTO SOMME ST IEN TURN LEFT INTO MAIN STREET PASS HALFWAY TOY ENDALE SHOPPING CENTRE AND THEN RETURN ALONG	AND THEN REET TAXI OTA, MINI M MAIN STRE	PERATE ALONG MANDELA HIGHWAY TILL PASS MPOPHOMENI TAXI I FOLLOW FORWARD ROUTE TILL CROSS UMNGENI BRIDGE AND I RANK THEN PROCEED STRAIGHT CROSS HARVARD STREET, BELL MARKET, ROMAN CATHOLIC CHURCH, SUNFIELD AND THEN TURN EET TILL TURN LEFT INTO GUSH AVE AT MINI MARKET, TURN RIGHT TO MAIN STREET AND TURN RIGHT INTO MORLING STREET AND
12.3	22068A22068G0	0051239 - HOWICK TO MOUNT WEST.		
	FROM BELL STR		ND THEN C	OPERATE AS PER FORWARD ROUTE BACK TO MOUNT WEST BP
	RETURN ROUTE ARLINGTON SA LODGE, MULBE (R103) MAIN STI	E: FROM MOUNT WEST BP SERVICE STATION PROCEED / WMILL, AND THEN PROCEED INTO (P165) CURRY POST R RRY HILL GUEST HOUSE, FAIR FIELD TURN OFF, OLD HAI	OAD PASS	65) AND THEN PASS THE FOLLOWING LOCATIONS: GREEN FARM, I BALGOWAN TURN OFF CURRY'S POST STORE, CURRY'S POST ITEL, GROUNDCOVER, D369, D287 AND THEN TURN LEFT INTO I LEFT INTO BELL STREET LEADING TO BELL STREET TAXI RANK
	NB: NO RESTRIC	CTION FROM PICKING UP AND SETTING DOWN ON FORW E ROUTE ONLY AT TAXI STOPS DESIGNATED BY THE MUI	ARD AND F	RETURN JOURNEY, BUT PASSENGERS TO BE PICKED UP DROPPED
12.4		0051238 - HOWICK TO HILTON COLLEGE		
	ROUTE (2) TILL			T, TURN RIGHT INTO (R103) MAIN STREET AND THEN OPERATE AS) AND TURN LEFT INTO (M80) HILTON AVENUE PASS HILTON
	LEFT TO JOIN (N ZEERDERBERG	3) FREEWAY (WEST BOUND) AND THE PROCEED TILL HO	OWICK AND ILL CROSS	JE TILL TURN RIGHT INTO (R103) OLD HOWICK ROAD AND TURN D UNDERBERG OFF RAMP AT THE STOP SIGN TURN RIGHT INTO S UMNGENI BRIDGE AND TURN LEFT INTO MORLING STREET, TURN UTE OF (1.1) TO THE AFFECTED AREAS
12.5	22068A22068A0	0051242 - HOWICK TO DARGLE OLD POLICE STATION:		
		TREET TAXI RANK PROCEED STRAIGHT CROSS BELL ST ROUTE BACK TO DARGLE OLD POLICE STATION (KAMU).) TURN LEFT INTO (R103) MAIN STREET AND THEN OPERATE AS
	ENTRANCE TO AND THEN TURI AND TURN LEFT	D666), FINCHLY NURSEY, SALGADES FARM, (D17), DARG N RIGHT INTO (R103) PASS LIONS RIVER CATTLE SALE Y/	ILÉ SUPPLY ARD, THOK .ET LINK, LE	IRGLE ROAD AND THEN PASS THE FOLLOWING LOCATIONS: Y STORE, LIONS RIVER POLO GROUND, HEBRON HAVEN TURN OFF (ANS STORE, LIONS RIVER CEMENTERY, MANDELA MANUMENT EMAC TIMBERS, SUNFIELD, ROMAN CATHOLIC CHURCH, MINI ROCEED TO SOMME TAXI RANK.

	transport Department: Transport Province of KwaZulu-Natal		GAZETTE LGKZNG35-2023-NOV REGION: ALL
1)	Application Number: APP0166167	2)	Gazette Number: LGKZNG35-2023-NOV
3)	Applicant: BE DUMA ID NO. 7101060398087 Association: MAFUNZE MPUMUZA INADI INCWADI T.O.A	4)	Applicant Address: EKHOKHWANE LOCATION 410837 ELANDSKOP PIETERMARITZBURG 3226
5)	Existing Licence Holder: NOT APPLICABLE ID NO. NOT APPLICABLE	6)	Existing Licence Holder Address: NOT APPLICABLE
7)	Type of application: NEW OPERATING LICENCE	8)	Operating Licence Number: LGKZN0403000995
9)	Vehicle Type: MINIBUS	10)	1 X 15 (SEATED) + 0 (STANDING)
11)	Region: UMGUNGUNDLOVU		
12.1	22068T22068T00053561 - DINDI TO PIETERMARITZBURG		
	INBOUND: FROM DINDI TERMINUS – D1126 (KPV0068) TO EAST STREE ROUTE: D1126, MR7, MOSES MABHIDA (EDENDALE), LANGALIBALELE		
	OUTBOUND: FROM EAST STREET CLINIC RANK - EAST OFF BOOM (K ROUTE: MASUKWANA (EAST), BOON, PINE, MOSES MABHIDA (EDEND		
	ALTERNATIVE ROUTINGS		
	NONE		
	RESTRICTION		
	NONE		
	SPECIAL CONDITIONS		
	NONE		
	DISPUTES AGAINST MAFUNZE, MPUMUZA, INADI, INCWADI TAXI ASSO	DCIATION	
12.2	NONE. 22068T22068T00053563 - ELANDSKOP TO PIETERMARITZBURG		
12.2	INBOUND: FROM ELANDSKOP – ZONDI STORE TAXI TERMINUS MR7/ I ROUTE: D1122, MR7, MOSES MABHIDA (EDENDALE), LANGALIBALELE		
	OUTBOUND: FROM EAST STREET RANK NO.5 – BELOW EAST (KPC00) ROUTE: HOOSEN HAFFEJEE (BERG), MASUKWANA (EAST), BOOM, PIE ALTERNATIVE ROUTINGS. NONE.		
	RESTRICTION.		
	NONE. SPECIAL CONDITIONS		
	NONE DISPUTES AGAINST MAFUNZE, MPUMUZA, INADI, INCWADI TAXI ASSO	OCIATION.	
12.3	22068T22068T00053559 - MAGWAGWA TO PIETERMARITZBURG		
	INBOUND: FROM MAGWAGWA TERMINUS – P390 (KPV0016). ROUTE: VIA P390, P399, MR7, EDENDALE, LONGMARKET, RETIEF, BEF	RG TO EAST S	TREET CLINIC RANK – EAST OF BOOM (KPC0084).
	OUTBOUND: FROM EAST STREET CLINIC RANK- EAST OFF BOOM (KP ROUTE: VIA EAST, BOOM, PINE, KEATE, EDENDALE, MR7, P390, P399		VA TERMINUS – P390 (KPV0016).
12.4	22068T22068T00053560 - TAFULENI TO PIETERMARITZBURG		
	INBOUND: FROM TAFULENI TERMINUS – D1128 (KPV0062) ROUTE VIA D1128, MR7, EDENDALE, LONGMARKET, RETIEF, BERG, EA	AST TO EAST	STREET CLINIC RANK – EAST OF BOOM (KPC0084).
	OUTBOUND: FROM EAST STREET CLINIC RANK- EAST OFF BOOM (KPC ROUTE VIA EAST, BOOM, PINE, KEATE, EDENDALE, MR7, D1128 TO TA		IINUS – D1128 (KPV0062).
12.5	22068T22068T00053565 - 10. NCWADI TO PIETERMARITZBURG		
	INBOUND FROM: NCWADI TO BERG STREET RANK NO.5 – BELOW EA	ST (KPC0028)	L.
	ROUTE: P121, MR7, MOSES MABHIDA (EDENDALE), LANGALIBALELE (LONGMARKET), RETIEF, HOOSEN HAFFEJEE (BERG).
	OUTBOUND FROM: BERG STREET RANK NO.5 – BELOW EAST (KPC0)	28) TO NCWA	DI.
	ROUTE: HOOSEN HAFFEJEE (BERG), MASUKWANA (EAST), PIETERM		
	DISPUTES AGAINST MAFUNZE, MPUMUZA, INADI, INCWADI TAXI ASS		
	DISPUTES AGAINST MAFUNZE, MPUMUZA, INADI, INCWADI TAXI ASS NONE	UCIATION	

		transport Department: Transport Province of KwaZulu-Natal		GAZETTE LGKZNG35-2023-NOV REGION: ALL
12.6	22068T22068T00	053566 - 11. QANDA TO PIETERMARITZI	JURG	
			TO EAST STREET CLINIC RANK – EAST C NGALIBALELE (LONGMARKET), RETIEF, I	DFF BOOM (KPC0084). HOOSEN HAFFEJEE (BERG), MASUKWANA (EAST).
		DM: EAST STREET CLINIC RANK – EAST WANA (EAST), BOOM, PINE, MOSES MA	OFF BOOM (KPC0084) TO QANDA TERMI BHIDA (EDENDALE) MR7, D1127.	NUS – D1127 (KPV0065).
	ALTERNATIVE R NONE RESTRICTION NONE SPECIAL CONDI NONE DISPUTES AGAI NONE.		ADI TAXI ASSOCIATION	
12.7	22068T22068T00	053555 - 1. MAFUNZE TO PIETERMARIT	ZBURG	
	OUTBOUND.	E ROUTE VIA D1123, D1124, MR 7, EDEN REET RANK NO. 5 - BELOW EAST (KPC0		BERG STREET RANK NO. 5 – BELOW EAST (KPC0028).
12.8		G, EAST, PIETERMARITZ, PINE, KÈATE, 053556 - 2. GIBSON GATE TO PITERMAR	EDÉNDALE, MR 7, D1124, D1123 TO MAFU	JNZE – D1123(KPV0036).
12.0	INBOUND FROM ROUTE: VIA UNN TO BERG STREE	: GIBSON GATE TERMINUS – SEVONTEI AIMED ROAD, D1124, MR7, EDENDALE, ET RANK NO.5 – BELOW EAST (KPC0028 MI: BERG STREET RANK, NO. 5 BELOW	N PRISON (KPV0032). LONGMARKET, RETIEF, BERG I.	
	ROUTE VIA BER		EDENDALE, MR [´] 7, D1124, UNNAMED ROA	ND
12.9		053557 - 3. ZONDI STORE TO PIETERMA	,	
		: MAFAKATHINI – ZONDI STORE – D1122 22, MR7, EDENDALE, LONGMARKET, RE	/P 402 (KPV0012). TEF, BERG TO BERG STREET RANK NO.5	5 – BELOW EAST (KPC0028).
		DM:BERG STREET RANK NO.5 BELOW E G, EAST, PIETERMARITZ, PINE, KEATE,		I – ZONDI STORE – D1122/P402 (KPV0012).
12.10	22068T22068T00	053558 - 4. MASWAZINI TO PIETERMARI	TZBURG	
		: MASWAZINI TERMINUS – D1139 (KPV0 39, P402, MR7, EDENDALE, LONGMARKE	084). T, RETIEF, BERG TO BERG STREET RAN	K NO.5 – BELOW EAST (KPC0028).
	OUTBOUND FRO ROUTE VIA BER	OM: BERG STREET RANK NO.5 BELOW E RG, EAST, PIETERMARITZ, PINE, KEATE	AST (KPC0028) EDENDALE, MR7, D1139 TO MASWAZIN	II TERMINUS – D1139 (KPV0084).

2	Department: Transport Province of KwaZulu-Natal		GAZETTE LGKZNG35-2023-NOV REGION: ALL
1)	Application Number: APP0166301	2)	Gazette Number: LGKZNG35-2023-NOV
3)	Applicant: MA MKHIZE ID NO. 5201045682084 Association: MIDLANDS TAXI ASSOCIATION	4)	Applicant Address: A376 INGWE ROAD MPOPHOMENI T/SHIP MERRIVALE
5)	Existing Licence Holder: NOT APPLICABLE ID NO. NOT APPLICABLE	6)	3291 Existing Licence Holder Address: NOT APPLICABLE
7)	Type of application: NEW OPERATING LICENCE	8)	Operating Licence Number: NOTAVAILABLE
9)	Vehicle Type: MINIBUS	10)	1 X 15 (SEATED) + 0 (STANDING)
11)	Region: UMGUNGUNDLOVU		
12.1	22068322068T10051237 - MPOPHOMENI TO PIETERMARITZBURG		
	FROM MPOPHOMENI TAXI RANK PROCEED INTO MANDELA HIGHWAY RIGHT TO JOIN (N3) FREEWAY (EAST BOUND) AND THEN OPERATE AS		
	FROM MASUKWANE TAXI RANK, TURN LEFT INTO (M70) CHURCH STR TILL HOWICK AND UNDERBERG OFF RAMP, AT THE STOP SIGN, TURN ROUTE BACK TO MPOPHOMENI.		
	NB: RESTRICTED FROM PICKING UP ON FORWARD ROUTE BETWEEN BOSHOFF STREET, ONLY PICK UP MPOPHOMENI AND INTENDED PAS CHARGE, BUT PASSENGERS TO BE DROPPED OFF ALONG THE ROUT	SENGERS ON	LY AND CONVEY THEM TO MASUKWANE TAXI RANK FREE OF
2.2	22068A22068300051236 - HOWICK TO MPOPHOMENI		
	FROM APPROVED TAXI RANK IN HOWICK, SOMME STREET TURN RIGI PASS THE FOLLOWING LOCATIONS SARMCOL, MIDLANDS HOSPITAL I. ROAD, TURN RIGHT AT TRAFFIC LIGHTS AT MERRIVALE SHELL SERVI STORES, TUMBLE ROAD, EMAKANINI, N.P.B. AND THEN TURN RIGHT I CHRIS HANI HIGHWAY THEN TURN LEFT INTO MHLONGO ROAD AT ST PASS MPOPHOMENI TAXI RANK PROCEED ALONG THE SAME ROAD T EBUMNANDINI, MPOPHOMENI CEMENTARY AND WARD 8 (EMASHING	(ENKAMBINI), ICE STATION, NTO MANDEL ANNE TRANS ILL PASS TRA	GREENFIELD, ESOKENI AND THEN PROCEED INTO ZEEDERBERG TURN RIGHT INTO R617 BOSTON ROAD AND THEN PASS SATAN A HIGHWAY, TURN RIGHT INTO TAMBO ROAD, TURN LEFT INTO SITS TAXI RANK, TURN RIGHT INTO MANDELA HIGHWAY THEN
	FROM WARD 8 (EMASHINGENI), MPOPHOMENI CEMENTARY AND EBL RANK AND EMHLANGENI THEN TURN RIGHT INTO (R617) BOSTON RO THEN TURN LEFT INTO MORLING STREET. TURN RIGHT INTO SOMME STREET AND THEN TURN LEFT INTO MAIN STREET PASS HALFWAY TO LEFT INTO GREENDALE SHOPPING CENTRE AND THEN RETURN ALOI INTO MARE STREET, TURN RIGHT INTO KARKLOOF ROAD AND PROC TURN INTO SOMME STREET TAXI RANK.	AD AND THEN STREET TAXI OYOTA, MINI M NG MAIN STRE	FOLLOW FORWARD ROUTE TILL CROSS UMNGENI BRIDGE AND RANK THEN PROCEED STRAIGHT CROSS HARVARD STREET, BEL JARKET, ROMAN CATHOLIC CHURCH, SUNFIELD AND THEN TURN ET TILL TURN LEFT INTO GUSH AVE AT MINI MARKET, TURN RIGH
12.3	22068A22068G00051239 - HOWICK TO MOUNT WEST.		
	FROM BELL STREET TAXI RANK, TURN LEFT INTO (R103) MAIN STREE SERVICE STATION.	T AND THEN (OPERATE AS PER FORWARD ROUTE BACK TO MOUNT WEST BP
	RETURN ROUTE: FROM MOUNT WEST BP SERVICE STATION PROCEE ARLINGTON SAWMILL, AND THEN PROCEED INTO (P165) CURRY POS' LODGE, MULBERRY HILL GUEST HOUSE, FAIR FIELD TURN OFF, OLD ' (R103) MAIN STREET PROCEED TILL TURN RIGHT INTO SOMME STREE OPPOSITE HOWICK FALLS GARAGE.	T ROAD PASS HALLIWEL HO	BALGOWAN TURN OFF CURRY'S POST STORE, CURRY'S POST TEL, GROUNDCOVER, D369, D287 AND THEN TURN LEFT INTO
	NB: NO RESTRICTION FROM PICKING UP AND SETTING DOWN ON FOU OFF ALONG THE ROUTE ONLY AT TAXI STOPS DESIGNATED BY THE M		
2.4	22068A22068T10051238 - HOWICK TO HILTON COLLEGE		
	FROM SOMME STREET TAXI RANK IN HOWICK TURN RIGHT INTO HAR ROUTE (2) TILL CEDARA INTERCHANGE AND TURN INTO (R103) OLD H CENTRE AND PROCEED TILL HILTON COLLEGE MAIN ENTRANCE.		
	FROM HILTON COLLEGE (MAIN ENTRANCE) PROCEED ALONG (M80) H LEFT TO JOIN (M3) FREEWAY (WEST BOUND) AND THE PROCEED TILL ZEERDERBERG ROAD AND THEN OPERATE AS PER FORWARD ROUT RIGHT INTO SOMME STREET TAXI RANK AND THEN OPERATE AS PER	HOWICK ANI E TILL CROSS	D UNDERBERG OFF RAMP AT THE STOP SIGN TURN RIGHT INTO UMNGENI BRIDGE AND TURN LEFT INTO MORLING STREET, TURN
2.5	22068A22068A00051242 - HOWICK TO DARGLE OLD POLICE STATION		•
	FROM SOMME STREET TAXI RANK PROCEED STRAIGHT CROSS BELL PER FORWARD ROUTE BACK TO DARGLE OLD POLICE STATION (KAW		TURN LEFT INTO (R103) MAIN STREET AND THEN OPERATE AS
	RETURN ROUTE: FROM DARGLE OLD POLICE STATION OPERATE ALC ENTRANCE TO (D666), FINCHLY NURSEY, SALGADES FARM, (D17), DA AND THEN TURN RIGHT INTO (R103) PASS LIONS RIVER CATTLE SALE	RGLE SUPPLY	STORE, LIONS RIVER POLO GROUND, HEBRON HAVEN TURN OF

		transport Department: Transport Province of KwaZulu-Natal		GAZETTE LGKZNG35-2023-NOV REGION: ALL
1)	Application Nun	nber: APP0166323	2)	Gazette Number: LGKZNG35-2023-NOV
3)	Applicant: JB No ID NO. 58060253 Association: GF		4)	Applicant Address: 19 HAWARD ROAD PIETERMARITZBURG
5)	Existing Licence ID NO. NOT APF	e Holder: NOT APPLICABLE LICABLE	6)	3201 Existing Licence Holder Address: NOT APPLICABLE
7)	Type of applicat	ion: NEW OPERATING LICENCE	8)	Operating Licence Number: NOTAVAILABLE
9)	Vehicle Type: M	INIBUS	10)	1 X 14 (SEATED) + 0 (STANDING)
11)	Region: UMGUN	IGUNDLOVU		
12.1	22068T22068T00	049510 - CHARTER SERVICE		
	FROM APPROVE PASSENGERS E		THE PROVINCE O	F KWAZULU-NATAL ONLY. NO PICKING UP OR SETTING DOWN OF
12.2	22068T22068T00	049164 - LINCOLN MEADE TO FREEDOM SQUARE F	PIETERMARITZBU	IRG
	INTO DUNSBY R SURREY ROAD, MARKET ROAD	OAD INTO GRIMTHORPE ROAD LEFT INTO MURRA INTO BOSCHOFF STREET INTO LONGMARKET STF TO MARKET ROAD TO FREEDOM SQUARE TERMIN	Y ROAD INTO HES REET LEFT INTO F US. OUTBOUND: I	FORD ROADS ALONG STAMFORD ROAD INTO MCPHRSON ROAD SKETH DRIVE LEFT INTO NEW ENGLAND ROAD RIGHT INTO RETIEF STREET LEFT INTO CHURCH STREET LEFT INTO OLD FROM FREEDOM SQUARE TERMINUS RIGHT INTO LONGMARKET ROUTE TO POINT OF ORIGIN AT LINCOLN MEADE TERMINUS.
12.3	22068T22068T00	049165 - MKHONDENI TO FREEDOM SQUARE PIET	ERMARITZBURG	
	PORTLAND ROA	D, LEFT INTO CB DOWNS ROAD RIGHT INTO MARK	ET ROAD INTO N	ESTER BROWN ROADS INTO SHORTS RETREATS ROAD LEFT INTO 3 LEFT INTO DURBAN ROAD, INTO COMMERCIAL ROAD, RIGHTINTO EFT INTO OLD MARKET STREET TO FREEDOM SQUARE TERMINUS.
	MARKET STREE OUTBOUND: FR DURBAN ROAD, MURRAY ROAD,	T TO FREEDOM SQUARE TERMINUS. OM FREEDOM SQUARE TERMINUS INTO ARCHBELI LEFT INTO BLACKBURROW ROAD RIGHT INTO HES	L STREET, LEFT I SKETH DRIVE, RIO	ROAD OFF RAMPLEFT INTO CHURCH STREET LEFT INTO OLD NTOLOOP STREET, RIGHT INTO COMMERCIAL STREET, INTO GHT INTO FOXON ROAD, LEFT INTO VARLEY ROAD, RIGHT INTO HT INTO SHORTS RETREATS ROAD TO MKHONDENI TERMINUS AT
12.4	22068T20018300	049166 - LYNFIELD PARK TO FREEDOM SQUARE P	IETERMARITZBUR	RG
	COMMERCIAL R TERMINUS AT F FREEDOM SQUA	OAD LEFT INTO LONGMARKET STREET, LEFT INTO REEDOM SQUARE.	RETIEF STREET	LEFT INTO MARKET STREET LEFT INTO N3 DURBAN ROAD INTO LEFT INTO CHURCH STREET LEFT INTO OLD MARKET STREET TO OUTBOUND: FROM TERMINUS AT O COMMERCIAL ROAD, INTO DURBAN ROAD, INTO N3, LEFT INTO NUS AT LYNFIELD PARK.

		transport Department: Transport Province of KwaZulu-Natal		GAZETTE LGKZNG35-2023-NOV REGION: ALL
1)	Application Nur	nber: APP0166325	2)	Gazette Number: LGKZNG35-2023-NOV
3)	Applicant: DN M ID NO. 64062509 Association: MI		4)	Applicant Address: PO BOX 10043 MERRIVALE
5)	Existing Licenc ID NO. NOT APP	e Holder: NOT APPLICABLE PLICABLE	6)	3291 Existing Licence Holder Address: NOT APPLICABLE
7) 9) 11)	Type of applicat Vehicle Type: M Region: UMGUN		8) 10)	Operating Licence Number: NOTAVAILABLE 1 X 15 (SEATED) + 0 (STANDING)
12.1	22068322068T10	0051237 - MPOPHOMENI TO PIETERMARITZBURG		
		MENI TAXI RANK PROCEED INTO MANDELA HIGHWAY, TUR (N3) FREEWAY (EAST BOUND) AND THEN OPERATE AS PEP		INTO (R617) BOSTON ROAD AND THEN PROCEED TILL TURN (2) TO MASUKWANE TAXI RANK IN PIETERMARITZBURG.
	TILL HOWICK AN	IANE TAXI RANK, TURN LEFT INTO (M70) CHURCH STREET, ND UNDERBERG OFF RAMP, AT THE STOP SIGN, TURN LEF D MPOPHOMENI.	turn le T into (f	EFT TO JOIN (N3) FREEWAY (WEST BOUND) AND THEN PROCEED R617) BOSTON ROAD AND THEN OPERATE AS PER FORWARD
	BOSHOFF STRE	D FROM PICKING UP ON FORWARD ROUTE BETWEEN CHA EET, ONLY PICK UP MPOPHOMENI AND INTENDED PASSEN ASSENGERS TO BE DROPPED OFF ALONG THE ROUTE, ON	GERS ON	N ROAD AND CHURCH STREET, BUT AT SELGRO CENTRE ALONG ILY AND CONVEY THEM TO MASUKWANE TAXI RANK FREE OF HE TAXI STOPS DESIGNATED BY THE MUNICIPALITY.
12.2	22068A22068300	0051236 - HOWICK TO MPOPHOMENI		
	PASS THE FOLL ROAD, TURN RI STORES, TUMB CHRIS HANI HIG PASS MPOPHOI	OWING LOCATIONS SARMCOL, MIDLANDS HOSPITAL (ENK GHT AT TRAFFIC LIGHTS AT MERRIVALE SHELL SERVICE S LE ROAD, EMAKANINI, N.P.B. AND THEN TURN RIGHT INTO HWAY THEN TURN LEFT INTO MHLONGO ROAD AT ST. ANN	AMBINI) TATION, MANDEL NE TRAN	/ARD STREET, TURN RIGHT INTO R103 MAIN STREET AND THEN GREENFIELD, ESOKENI AND THEN PROCEED INTO ZEEDERBERG TURN RIGHT INTO R617 BOSTON ROAD AND THEN PASS SATAN A HIGHWAY, TURN RIGHT INTO TAMBO ROAD, TURN LEFT INTO SITS TAXI RANK, TURN RIGHT INTO MANDELA HIGHWAY THEN NSITS TAXI RANK AT ANGLICAN CHURCH THEN PROCEED TO
	RANK AND EMH THEN TURN LEF STREET AND TH LEFT INTO GRE INTO MARE STR	LANGENI THEN TURN RIGHT INTO (R617) BOSTON ROAD A TT INTO MORLING STREET, TURN RIGHT INTO SOMME STRE TEN TURN LEFT INTO MAIN STREET PASS HALFWAY TOYOT ENDALE SHOPPING CENTRE AND THEN RETURN ALONG M	ND THEN EET TAX TA, MINI I AIN STRI	PERATE ALONG MANDELA HIGHWAY TILL PASS MPOPHOMENI TAXI FOLLOW FORWARD ROUTE TILL CROSS UMNGENI BRIDGE AND RANK THEN PROCEED STRAIGHT CROSS HARVARD STREET, BELL WARKET, ROMAN CATHOLIC CHURCH, SUNFIELD AND THEN TURN EET TILL TURN LEFT INTO GUSH AVE AT MINI MARKET, TURN RIGHT O MAIN STREET AND TURN RIGHT INTO MORLING STREET AND
12.3	22068A22068G0	0051239 - HOWICK TO MOUNT WEST.		
	FROM BELL STR		D THEN	OPERATE AS PER FORWARD ROUTE BACK TO MOUNT WEST BP
	RETURN ROUTE ARLINGTON SA LODGE, MULBE (R103) MAIN STI	E: FROM MOUNT WEST BP SERVICE STATION PROCEED ALI WMILL, AND THEN PROCEED INTO (P165) CURRY POST RO/ RRY HILL GUEST HOUSE, FAIR FIELD TURN OFF, OLD HALL	AD PÀSS IWEL HO	65) AND THEN PASS THE FOLLOWING LOCATIONS: GREEN FARM, BALGOWAN TURN OFF CURRY'S POST STORE, CURRY'S POST TEL, GROUNDCOVER, D369, D287 AND THEN TURN LEFT INTO LEFT INTO BELL STREET LEADING TO BELL STREET TAXI RANK
	OFF ALONG TH	E ROUTE ONLY AT TAXI STOPS DESIGNATED BY THE MUNIC		RETURN JOURNEY, BUT PASSENGERS TO BE PICKED UP DROPPED
12.4		0051238 - HOWICK TO HILTON COLLEGE		
	ROUTE (2) TILL			T, TURN RIGHT INTO (R103) MAIN STREET AND THEN OPERATE AS AND TURN LEFT INTO (M80) HILTON AVENUE PASS HILTON
	LEFT TO JOIN (N ZEERDERBERG	N3) FREEWAY (WEST BOUND) AND THE PROCEED TILL HOV	VICK AN	JE TILL TURN RIGHT INTO (R103) OLD HOWICK ROAD AND TURN D UNDERBERG OFF RAMP AT THE STOP SIGN TURN RIGHT INTO UMNGENI BRIDGE AND TURN LEFT INTO MORLING STREET, TURN UTE OF (1.1) TO THE AFFECTED AREAS
12.5	22068A22068A0	0051242 - HOWICK TO DARGLE OLD POLICE STATION:		
		STREET TAXI RANK PROCEED STRAIGHT CROSS BELL STR ROUTE BACK TO DARGLE OLD POLICE STATION (KAMU).	EET AND	TURN LEFT INTO (R103) MAIN STREET AND THEN OPERATE AS
	RETURN ROUTE: FROM DARGLE OLD POLICE STATION OPERATE ALONG (P134) DARGLE ROAD AND THEN PASS THE FOLLOWING LOCATIONS: ENTRANCE TO (D666), FINCHLY NURSEY, SALGADES FARM, (D17), DARGLE SUPPLY STORE, LIONS RIVER POLO GROUND, HEBRON HAVEN TURN OFF AND THEN TURN RIGHT INTO (R103) PASS LIONS RIVER CATTLE SALE YARD, THOKANS STORE, LIONS RIVER CEMENTERY, MANDELA MANUMENT AND THEN TURN RIGHT INTO (R103) MAIN STREET PASS TWEEDIE STORE, PALLET LINK, LEMAC TIMBERS, SUNFIELD, ROMAN CATHOLIC CHURCH, MINI MARKET, TOYOTA HALFWAY AND THEN TURN RIGHT INTO SOMME STREET AND PROCEED TO SOMME TAXI RANK.			

		transport		GAZETTE	
22		Department:			
		Transport Province of KwaZulu-Natal		REGION: ALL	
	Application Num	nber: APP0166191	•	Gazette Number: LGKZNG35-2023-NOV	
3)	Applicant: SN D	LADLA	2) 4)	Applicant Address:	
	D NO. 74090255 Association: MI	544087 DLANDS TAXI ASSOCIATION		PO BOX 799 HOWICK	
	Existing Licence D NO. NOT APF	• Holder: NOT APPLICABLE LICABLE	6)	3290 Existing Licence Holder Address: NOT APPLICABLE	
7) -	Type of applicat	ion: NEW OPERATING LICENCE	8)	Operating Licence Number: NOTAVAILABLE	
	Vehicle Type: M		10)	1 X 13 (SEATED) + 0 (STANDING)	
11)	Region: UMGUN	051237 - MPOPHOMENI TO PIETERMARITZBURG			
			Y, TURN RIGHT	INTO (R617) BOSTON ROAD AND THEN PROCEED TILL TURN	
				(2) TO MASUKWANE TAXI RANK IN PIETERMARITZBURG.	
	TILL HOWICK AN			FT TO JOIN (N3) FREEWAY (WEST BOUND) AND THEN PROCEED 617) BOSTON ROAD AND THEN OPERATE AS PER FORWARD	
	BOSHOFF STRE	ET, ONLY PICK UP MPOPHOMENI AND INTENDED PA	ASSENGERS ON	I ROAD AND CHURCH STREET, BUT AT SELGRO CENTRE ALONG LY AND CONVEY THEM TO MASUKWANE TAXI RANK FREE OF HE TAXI STOPS DESIGNATED BY THE MUNICIPALITY.	
12.2		0051241 - HOWICK TO GREYTOWN			
	KARKLOOF ROA ESTATE AND TH (R74) LEADING 1	D AND THEN PROCEED ALONG THIS ROAD TILL PAS EN TURN RIGHT AT THE INTERSECTION OF (P141) K	SS GARTMORE F	RN LEFT INTO (R103) MAIN STREET, TURN RIGHT INTO (P141) "ARM TURN OFF, THIRSTLEDOWN COUNTRY HOUSE MBONA) AND (R622) THEN PROCEED ALONG (R622), TURN RIGHT INTO N RIGHT INTO BELL STREET INTO GREYTOWN LEADING TO TAXI	
		EET TAXI RANK IN GREYTOWN, TURN LEFT INTO DU DELL STREET TAXI RANK IN HOWICK.	JRBAN ROAD PF	ROCEED INTO (R74) AND THEN OPERATE AS PER FORWARD	
12.3		051236 - HOWICK TO MPOPHOMENI			
	PASS THE FOLL ROAD, TURN RIG STORES, TUMBI CHRIS HANI HIG PASS MPOPHON	OWING LOCATIONS SARMCOL, MIDLANDS HOSPITA 3HT AT TRAFFIC LIGHTS AT MERRIVALE SHELL SER LE ROAD, EMAKANINI, N.P.B. AND THEN TURN RIGHT HWAY THEN TURN LEFT INTO MHLONGO ROAD AT	L (ENKAMBINI), VICE STATION, I INTO MANDEL/ ST. ANNE TRANS I TILL PASS TRA	ARD STREET, TURN RIGHT INTO R103 MAIN STREET AND THEN GREENFIELD, ESOKENI AND THEN PROCEED INTO ZEEDERBERG IURN RIGHT INTO R617 BOSTON ROAD AND THEN PASS SATAN A HIGHWAY, TURN RIGHT INTO TAMBO ROAD, TURN LEFT INTO SITS TAXI RANK, TURN RIGHT INTO MANDELA HIGHWAY THEN NSITS TAXI RANK AT ANGLICAN CHURCH THEN PROCEED TO	
	FROM WARD 8 (EMASHINGENI), MPOPHOMENI CEMENTARY AND EBUMNANDINI OPERATE ALONG MANDELA HIGHWAY TILL PASS MPOPHOMENI TAX RANK AND EMHLANGENI THEN TURN RIGHT INTO (R617) BOSTON ROAD AND THEN FOLLOW FORWARD ROUTE TILL CROSS UMNGENI BRIDGE AND THEN TURN LEFT INTO MORLING STREET, TURN RIGHT INTO SOMME STREET TAXI RANK THEN PROCEED STRAIGHT CROSS HARVARD STREET, BEL STREET AND THEN TURN LEFT INTO MAIN STREET PASS HALFWAY TOYOTA, MINI MARKET, ROMAN CATHOLIC CHURCH, SUNFIELD AND THEN LEFT INTO GREENDALE SHOPPING CENTRE AND THEN RETURN ALONG MAIN STREET TILL TURN LEFT INTO GUSH AVE AT MINI MARKET, TURN RIGH INTO MARE STREET, TURN RIGHT INTO KARKLOOF ROAD AND PROCEED LEFT INTO MAIN STREET AND TURN RIGHT INTO MORLING STREET AND TURN INTO SOMME STREET TAXI RANK.				
12.4	22068A22068A00	0051243 - HOWICK TO NOTTINGHAM ROAD.			
		TREET TAXI RANK IN HOWICK PROCEED STRAIGHT PERATE AS PER FORWARD ROUTE TO NOTTINGHAN		RD STREET, BELL STREET AND THEN TURN LEFT INTO (R103) MAIN	
	RETURN ROUTE	L			
	SCHOOL, D830, DIGGY WIGGLY TURN LEFT INTO	BALGOWAN TRAIN STATION, SWISS AND CHÉESE, E FARM STALL, LIONS RIVER SALE CATTLE SALE YAR	D18, GRANNY MO D, THOKANS ST .ET LINK, LEMAC	G LOCATIONS, RAWDOWNS HOTEL, ENTRANCE TO VILLAGE JUSE HOTEL, LIDGETTON SHOPS, ST IVES STUD ENTRANCE TO ORE LIONS RIVER CEMETERY, MANDELA MANUMENT AND THEN TIMBERS, SUNFIELD, ROMAN CATHOLIC CHURCH, MINI MARKET, REET TAXI RANK IN HOWICK.	
12.5		0051239 - HOWICK TO MOUNT WEST.			
	FROM BELL STR SERVICE STATIO		EET AND THEN C	PPERATE AS PER FORWARD ROUTE BACK TO MOUNT WEST BP	
	ARLINGTON SAU LODGE, MULBER (R103) MAIN STR	VMILL, AND THEN PROCEED INTO (P165) CURRY PO RRY HILL GUEST HOUSE, FAIR FIELD TURN OFF, OLI	ST ROAD PASS	5) AND THEN PASS THE FOLLOWING LOCATIONS: GREEN FARM, BALGOWAN TURN OFF CURRY'S POST STORE, CURRY'S POST TEL, GROUNDCOVER, D369, D287 AND THEN TURN LEFT INTO LEFT INTO BELL STREET LEADING TO BELL STREET TAXI RANK	
		TION FROM PICKING UP AND SETTING DOWN ON F ROUTE ONLY AT TAXI STOPS DESIGNATED BY THE		ETURN JOURNEY, BUT PASSENGERS TO BE PICKED UP DROPPED	

		transport Department: Transport Province of KwaZulu-Natal	GAZETTE LGKZNG35-2023-NOV REGION: ALL
12.6	22068A22068T10	0051238 - HOWICK TO HILTON COLLEGE	
	ROUTE (2) TILL		HARVARD STREET, TURN RIGHT INTO (R103) MAIN STREET AND THEN OPERATE AS ILD HOWICK ROAD AND TURN LEFT INTO (M80) HILTON AVENUE PASS HILTON
	LEFT TO JOIN (N ZEERDERBERG	N3) FREEWAY (WEST BOUND) AND THE PROCEED ROAD AND THEN OPERATE AS PER FORWARD R	80) HILTON AVENUE TILL TURN RIGHT INTO (R103) OLD HOWICK ROAD AND TURN TILL HOWICK AND UNDERBERG OFF RAMP AT THE STOP SIGN TURN RIGHT INTO OUTE TILL CROSS UMNGENI BRIDGE AND TURN LEFT INTO MORLING STREET, TURN PER RETURN ROUTE OF (1.1) TO THE AFFECTED AREAS
12.7	22068A22068A0	0051240 - HOWICK TO KARKLOOF	
		REET TAXI RANK TURN LEFT INTO (R103) MAIN ST ITE BACK TO KARKLOOF.	REET TURN RIGHT INTO (P141) KARKLOOF ROAD AND THEN OPERATE AS PER
	RETURN ROUTE	Ξ.	
			G (D185) TILL TURN LEFT INTO (P145) AND TURN RIGHT INTO (P141) KARKLOOF ROAD RIGHT INTO BELL TAXI RANK OPPOSITE HOWICK FALLS GARRAGE.
	ALTERNATIVE F	ROUTE.	
	FROM BELL ST RESERVE WEST		REET AND THEN OPERATE AS PER FORWARD ROUTE BACK TO KARKLOOF
	RETURN ROUTE	Ξ.	
		DF RESERVE WEST (GUY FARM) OPERATE ALONG HEN OPERATE AS PER ROUTE (9) TO BELL STREE	S (D815) TURN LEFT INTO (P165) CURRYS POST ROAD TURN LEFT INTO (R103) MAIN T TAXI RANK.
12.8	22068A22068A0	0051242 - HOWICK TO DARGLE OLD POLICE STA	TION:
		STREET TAXI RANK PROCEED STRAIGHT CROSS ROUTE BACK TO DARGLE OLD POLICE STATION	BELL STREET AND TURN LEFT INTO (R103) MAIN STREET AND THEN OPERATE AS (KAMU).
	ENTRANCE TO AND THEN TURI AND TURN LEFT	(D666), FINCHLY NURSEY, SALGADES FARM, (D17 N RIGHT INTO (R103) PASS LIONS RIVER CATTLE F INTO (R103) MAIN STREET PASS TWEEDIE STOR	ALONG (P134) DARGLE ROAD AND THEN PASS THE FOLLOWING LOCATIONS:), DARGLE SUPPLY STORE, LIONS RIVER POLO GROUND, HEBRON HAVEN TURN OFF SALE YARD, THOKANS STORE, LIONS RIVER CEMENTERY, MANDELA MANUMENT E, PALLET LINK, LEMAC TIMBERS, SUNFIELD, ROMAN CATHOLIC CHURCH, MINI IE STREET AND PROCEED TO SOMME TAXI RANK.

	transport Department: Transport Province of KwaZulu-Natal		GAZETTE LGKZNG35-2023-NOV REGION: ALL	
1)	Application Number: APP0166270	2)	Gazette Number: LGKZNG35-2023-NOV	
3)	Applicant: PZ MKHIZE ID NO. 9308180039081 Association: ASHDOWN PAYIPINI TAXI ASSOCIATION	4)	Applicant Address: 29 TORRENS RD BISLEY PIETERMARITZBURG 3201	
5)	Existing Licence Holder: NOT APPLICABLE ID NO. NOT APPLICABLE	6)	Existing Licence Holder Address: NOT APPLICABLE	
7)	Type of application: NEW OPERATING LICENCE	8)	Operating Licence Number: NOTAVAILABLE	
9)	Vehicle Type: MINIBUS	10)	1 X 15 (SEATED) + 0 (STANDING)	
11)	Region: UMGUNGUNDLOVU			
12.1	2100GG2100GG00047287 - CHARTER SERVICE			
	FROM ASHDOWN TAXI RANK TO POINT WITHIN THE PROVINCE OF KZN	ONLY. NO P	ICKING UP OR SETTING DOWN OF PASSENGERS EN ROUTE.	
	 FROM DR DUBE, B18 MSIMANG, DABULAMANZI, MKHIZE'S HILL, OLD EDENDALE, MR7, MOSES MABHIDA (EDENDALE), LANGALIBALELE(LONGMARK RETIEF, PIETERMARITZ, BOSHOFF, CHURCH, OLD MARKET. OUTBOUND FROM FREEDOM SQUARE TERMINAL NO.1 - OFF (KPC0007) TO ASHDOWN TERMINUS'S/DR. DUBE (KPE007). FROM: ARCHBELL, JABU NDLOVU(LOOP),MOSES MABHIDA (EDENDALE),MR7,OLD EDENDALE, MKHIZES HILL DABULAMANZI,MSIMANG,B18,DR.DUB ALTERNATE ROUTINGS: OUTBOUND: A. ARCHBELL, JABU NDLOVU (LOOP), WEST, PRINCE ALFRED, CAMPSDRIFT, MOSES OLD EDENDALE, MR7 OLD EDENDALE, MKHIZES HILL, DABULAMANZI MSIMANG 818, DR. DUBE. RESTRICTIONS: NONE DISPUTES AGAINST ASHDOWN TAXI ASSOCIATION ALTERNATE ROUTINGS: OUTBOUND: A.1 RETIEF, PIETERMARITZ, WEST STREET BUS/TAXI STATION, WEST, LOOP, MOSES MABHIDA (EDENDALE), MR7 OLD EDENDALE, HERCHENSOH A.2 RETIEF, PIETERMARITZ, WEST STREET BUS/TAXI STATION, WEST, PRINCE ALFRED, CAMPSB MABHIDA (EDENDALE), MR7 OLD EDENDALE, HERCHENSOH A.2 RETIEF, PIETERMARITZ, WEST STREET BUS/TAXI STATION, WEST, SURGER MOSES MABHIDA EDENDALE, MR7 OLD EDENDALE, HERCHENSOH A.2 RETIEF, PIETERMARITZ, WEST STREET BUS/TAXI STATION, WEST, PRINCE ALFRED, CAMPSB MABHIDA (EDENDALE), MR7 OLD EDENDALE, HERCHENSOH A.2 RETIEF, PIETERMARITZ, WEST STREET BUS/TAXI STATION, WEST, SURGER MOSES MABHIDA (EDENDALE, MR7 OLD EDENDALE, HERCHENSOH A.2 RETIEF, PIETERMARITZ, WEST STREET BUS/TAXI STATION, WEST, PRINCE ALFRED, CAMPSB MABHIDA (EDENDALE, MR7 OLD EDENDALE, HERCHENSOH A.2 RETIEF, PIETERMARITZ, WEST STREET BUS/TAXI STATION, WEST, SURGER MOSES MABHIDA (EDENDALE, MR7 OLD EDENDALE, HERCHENSOH A.2 RETIEF, PIETERMARITZ, WEST STREET BUS/TAXI STATION, WEST, PRINCE ALFRED, CAMPSB MABHIDA (EDENDALE, MR7 OLD EDENDALE, HERCHENSO A.3 RETIEF, PIETERMARITZ, WEST STREET BUS/TAXI STATION, WEST, SURGER MOSES MABHIDA (DOENDALE, MR7 OLD EDENDALE, HERCHENSO A.3 RETIEF, PIETERMARITZ, WEST STREET BUS/TAXI STATION, WEST, PRINCE ALFRED, CAMPSDRIFT, MOSES MABHIDA (DOENDALE), DOP, MOSE 			
	MABHIDA (EDENDALE), MR7 OLD EDENDALE, HERCHENSON. B1: RETIEF, BOOM, PINE, MOSES MABHIDA (EDENDALE), MR7, OLD EDENDALE, HERCHENSON. RESTRICTIONS: NONE SPECIAL CONDITIONS: NONE DISPUTES AGAINST ASHDOWN TAXI ASSOCIATION NONE.			

	transport Department: Transport Province of KwaZulu-Natal		GAZETTE LGKZNG35-2023-NOV REGION: ALL
1)	Application Number: APP0166282	2)	Gazette Number: LGKZNG35-2023-NOV
3)	Applicant: JB NGCOBO ID NO. 5806025368080 Association: GREYS CHASEVALLEY WOODLANDS TAXI ASSOCIATION	4)	Applicant Address: 19 HAWARD ROAD PIETERMARITZBURG 3201
5)	Existing Licence Holder: NOT APPLICABLE ID NO. NOT APPLICABLE	6)	Existing Licence Holder Address: NOT APPLICABLE
7)	Type of application: NEW OPERATING LICENCE	8)	Operating Licence Number: NOTAVAILABLE
9)	Vehicle Type: MINIBUS	10)	1 X 15 (SEATED) + 0 (STANDING)
11)	Region: UMGUNGUNDLOVU		
12.1	2100GG2100GG00047282 - OAK PARK TO FREEDOM SQUARE OAK PARK FROM (ORIGIN): OAK PARK TERMINUS - TOWN BUSH/IRELAN LONGMARKET (KPC0007). FORWARD ROUTE: IRELAND, L.KENNETH, R.MATHEW BARON, R.IRELAN MCCARTHY, L.TOWN BUSH, BECOMES CHATTERTON, L.VICTORIA, R.RE RETURN ROUTE: LONGMARKET, L.BOSHOF, BECOMES CHATTERTON, B RETURN MCCARTHY, R.TOWN BUSH.	ND, L.TOWN I	BUSH, L.MCCARTHY (CASCADES SHOPPING CENTER), RETURN ERMARITZ, L.BOSHOF, R.CHURCH, L.OLD MARKET.

	transport Department: Transport Province of KwaZulu-Natal		GAZETTE LGKZNG35-2023-NOV REGION: ALL
1)	Application Number: APP0166286	2)	Gazette Number: LGKZNG35-2023-NOV
3)	Applicant: JB NGCOBO ID NO. 5806025368080 Association: GREYS CHASEVALLEY WOODLANDS TAXI ASSOCIATION	4)	Applicant Address: 19 HAWARD ROAD PIETERMARITZBURG 3201
5)	Existing Licence Holder: NOT APPLICABLE ID NO. NOT APPLICABLE	6)	Existing Licence Holder Address: NOT APPLICABLE
7)	Type of application: NEW OPERATING LICENCE	8)	Operating Licence Number: NOTAVAILABLE
9)	Vehicle Type: MINIBUS	10)	1 X 15 (SEATED) + 0 (STANDING)
11)	Region: UMGUNGUNDLOVU		
12.1	2100GG2100GG00047282 - OAK PARK TO FREEDOM SQUARE OAK PARK FROM (ORIGIN): OAK PARK TERMINUS - TOWN BUSH/IRELA LONGMARKET (KPC0007). FORWARD ROUTE: IRELAND, L.KENNETH, R.MATHEW BARON, R.IRELA MCCARTHY, L.TOWN BUSH, BECOMES CHATTERTON, L.VICTORIA, R.R RETURN ROUTE: LONGMARKET, L.BOSHOF, BECOMES CHATTERTON, RETURN MCCARTHY, R.TOWN BUSH.	AND, L.TOWN I RETIEF, R.PIET	BUSH, LMCCARTHY (CASCADES SHOPPING CENTER), RETURN TERMARITZ, L.BOSHOF, R.CHURCH, L.OLD MARKET.

	D T	ransport epartment: ransport rovince of KwaZulu-Natal		GAZETTE LGKZNG35-2023-NOV REGION: ALL	
1)	Application Numbe	r: APP0166537	2)	Gazette Number: LGKZNG35-2023-NOV	
3)	Applicant: CR MPA ID NO. 6910255302 Association: MIDLA	NGASE 089 INDS TAXI ASSOCIATION	4)	Applicant Address: 1308 JAPAN SECTION MPOPHOMENI T/SHIP MERRIVALE 3291	
5)	Existing Licence He ID NO. NOT APPLIC	older: NOT APPLICABLE ABLE	6)	Existing Licence Holder Address: NOT APPLICABLE	
7)	Type of application	: NEW OPERATING LICENCE	8)	Operating Licence Number: NOTAVAILABLE	
9)	Vehicle Type: MINI	BUS	10)	1 X 15 (SEATED) + 0 (STANDING)	
11)	Region: UMGUNGL	INDLOVU			
12.1	22068322068T10051	237 - MPOPHOMENI TO PIETERMARITZBURG			
	FROM MPOPHOME RIGHT TO JOIN (N3)	NI TAXI RANK PROCEED INTO MANDELA HIGHWAY, TURI FREEWAY (EAST BOUND) AND THEN OPERATE AS PER	N RIGHT ROUTE	INTO (R617) BOSTON ROAD AND THEN PROCEED TILL TURN (2) TO MASUKWANE TAXI RANK IN PIETERMARITZBURG.	
		INDERBERG OFF RAMP, AT THE STOP SIGN, TURN LEFT		FT TO JOIN (N3) FREEWAY (WEST BOUND) AND THEN PROCEED 1617) BOSTON ROAD AND THEN OPERATE AS PER FORWARD	
	BOSHOFF STREET.	ROM PICKING UP ON FORWARD ROUTE BETWEEN CHAT ONLY PICK UP MPOPHOMENI AND INTENDED PASSENG SENGERS TO BE DROPPED OFF ALONG THE ROUTE, ON	ERS ON	N ROAD AND CHURCH STREET, BUT AT SELGRO CENTRE ALONG LY AND CONVEY THEM TO MASUKWANE TAXI RANK FREE OF HE TAXI STOPS DESIGNATED BY THE MUNICIPALITY.	
12.2	22068A22068300051	236 - HOWICK TO MPOPHOMENI			
	PASS THE FOLLOW ROAD, TURN RIGHT STORES, TUMBLE F CHRIS HANI HIGHW PASS MPOPHOMEN	ING LOCATIONS SARMCOL, MIDLANDS HOSPITAL (ENK, AT TRAFFIC LIGHTS AT MERRIVALE SHELL SERVICE ST (OAD, EMAKANINI, N.P.B. AND THEN TURN RIGHT INTO N AY THEN TURN LEFT INTO MHLONGO ROAD AT ST. ANN	AMBINI), ATION, IANDEL E TRAN	ARD STREET, TURN RIGHT INTO R103 MAIN STREET AND THEN GREENFIELD, ESOKENI AND THEN PROCEED INTO ZEEDERBERG TURN RIGHT INTO R617 BOSTON ROAD AND THEN PASS SATAN A HIGHWAY, TURN RIGHT INTO TAMBO ROAD, TURN LEFT INTO SITS TAXI RANK, TURN RIGHT INTO MANDELA HIGHWAY THEN NSITS TAXI RANK AT ANGLICAN CHURCH THEN PROCEED TO	
	FROM WARD 8 (EMASHINGENI), MPOPHOMENI CEMENTARY AND EBUMNANDINI OPERATE ALONG MANDELA HIGHWAY TILL PASS MPOPHOMENI TAXI RANK AND EMHLANGENI THEN TURN RIGHT INTO (R617) BOSTON ROAD AND THEN FOLLOW FORWARD ROUTE TILL CROSS UMNGENI BRIDGE AND THEN TURN LEFT INTO MORLING STREET, TURN RIGHT INTO SOMME STREET TAXI RANK THEN PROCEED STRAIGHT CROSS HARVARD STREET, BELL STREET AND THEN TURN LEFT INTO MAIN STREET PASS HALFWAY TOYOTA, MINI MARKET, ROMAN CATHOLIC CHURCH, SUNFIELD AND THEN TURN LEFT INTO GREENDALE SHOPPING CENTRE AND THEN RETURN ALONG MAIN STREET TILL TURN LEFT INTO GUSH AVE AT MINI MARKET, TURN RIGHT INTO MARE STREET, TURN RIGHT INTO KARKLOOF ROAD AND PROCEED LEFT INTO MAIN STREET AND TURN RIGHT INTO MORLING STREET AND TURN INTO SOMME STREET TAXI RANK.				
12.3	22068A22068T10051	238 - HOWICK TO HILTON COLLEGE			
	ROUTE (2) TILL CEE	EET TAXI RANK IN HOWICK TURN RIGHT INTO HARVARD IARA INTERCHANGE AND TURN INTO (R103) OLD HOWIC IEED TILL HILTON COLLEGE MAIN ENTRANCE.	STREE	T, TURN RIGHT INTO (R103) MAIN STREET AND THEN OPERATE AS AND TURN LEFT INTO (M80) HILTON AVENUE PASS HILTON	
	LEFT TO JOIN (N3) F ZEERDERBERG RO	REEWAY (WEST BOUND) AND THE PROCEED TILL HOW	ICK AN CROSS	E TILL TURN RIGHT INTO (R103) OLD HOWICK ROAD AND TURN D UNDERBERG OFF RAMP AT THE STOP SIGN TURN RIGHT INTO UMNGENI BRIDGE AND TURN LEFT INTO MORLING STREET, TURN JTE OF (1.1) TO THE AFFECTED AREAS	
12.4	22068A22068A00146	107 - SZ SIBISI ADDITIONAL AUTHORITY			
	TURN LEFT INTO ZE PIETERMARITZBUR PICK UP AT 06H15.F GREYTOWN ROAD WARTBURG PROCE D348 PROCEED STI PARK OF AT ISIPHO AT 15H00 AND ON F TURN RIGHT R614 S	EDERBERG ROAD TURN LEFT TO JOIN (N3) FREEWAY E G PROCEED INTO BOSHOFF STREET TURN RIGHT INTO ROM FREEDOM SQUARE TURN LEFT INTO OLD MARKE R33 PROCEED STRAIGHT PICK UP AT MOUNTAIN RISE P ED STRAIGHT TURN RIGHT TO JOIN TONGAT ROAD TUR RAIGHT TO EFAYE LOCATION AND BAMBANANI SETTING SAKHE GENERAL DEALER STORE.DEPART FROM ISIPH IETURN WITH D348 TURN LEFT INTO MOUNT ELIAS ROA	EASTBOI CHURC T TURN ROCEEI N LEFT DOWN OSAKHE D TURN	TURN RIGHT INTO GEEK ROAD TURN LEFT INTO HOLIDAY ROAD JND TURN LEFT INTO M40 CHARTERTON ROAD IN H STREET TURN LEFT OLD MARKET ROAD IN FREEDOM SQUARE RIGHT CHURCH STREET THE PROCCED STRAIGHT TURN INTO NEW D STRAIGHT TURN LEFT TO WARTBURG ROAD R614 PASS TO MOUNT ELIAS ROAD.PROCEED STRAIGHT TURN RIGHT INTO AT EFAYE PRIMARY SCHOOL ,THOLISIZWE HIGH SCHOOL AND GENERAL DEALER STORE AT 14H40 THOLISIZWE HIGH SCHOOL RIGHT TO TONGAAT ROAD R614 TURN LEFT COOL AIR ROAD AND TZBURG STTING DOWN AT MOUNTAIN RISE NO PICKING UP AND	

5		transport		GAZETTE		
		Transport		LGKZNG35-2023-NOV		
	ALL SAUL	Province of KwaZulu-Natal		REGION: ALL		
1)	Application Nur	nber: APP0166508	2)	Gazette Number: LGKZNG35-2023-NOV		
3)	Applicant: CR M ID NO. 69102553 Association: MI		4)	Applicant Address: 1308 JAPAN SECTION MPOPHOMENI T/SHIP MERRIVALE 3291		
5)	Existing Licence ID NO. NOT APP	e Holder: NOT APPLICABLE PLICABLE	6)	Existing Licence Holder Address: NOT APPLICABLE		
7)	Type of applicat	tion: NEW OPERATING LICENCE	8)	Operating Licence Number: NOTAVAILABLE		
9)	Vehicle Type: M	IINIBUS	10)	1 X 15 (SEATED) + 0 (STANDING)		
11)	Region: UMGUN					
12.1		0051239 - HOWICK TO MOUNT WEST.				
	SERVICE STATI) THEN (OPERATE AS PER FORWARD ROUTE BACK TO MOUNT WEST BP		
	RETURN ROUTE: FROM MOUNT WEST BP SERVICE STATION PROCEED ALONG (P165) AND THEN PASS THE FOLLOWING LOCATIONS: GREEN FARM ARLINGTON SAWMILL, AND THEN PROCEED INTO (P165) CURRY POST ROAD PASS BALGOWAN TURN OFF CURRY'S POST STORE, CURRY'S POST LODGE, MULBERRY HILL GUEST HOUSE, FAIR FIELD TURN OFF, OLD HALLIWEL HOTEL, GROUNDCOVER, D369, D287 AND THEN TURN LEFT INTO (R103) MAIN STREET PROCEED TILL TURN RIGHT INTO SOMME STREET AND TURN LEFT INTO BELL STREET LEADING TO BELL STREET TAXI RANK OPPOSITE HOWICK FALLS GARAGE.					
	NB: NO RESTRICTION FROM PICKING UP AND SETTING DOWN ON FORWARD AND RETURN JOURNEY, BUT PASSENGERS TO BE PICKED UP DROPPL OFF ALONG THE ROUTE ONLY AT TAXI STOPS DESIGNATED BY THE MUNICIPALITY.					
12.2	22068A22068A00051240 - HOWICK TO KARKLOOF					
	FROM BELL STREET TAXI RANK TURN LEFT INTO (R103) MAIN STREET TURN RIGHT INTO (P141) KARKLOOF ROAD AND THEN OPERATE AS PER FORWARD ROUTE BACK TO KARKLOOF.					
	RETURN ROUTE	<u>.</u>				
		OF RESERVE WEST (GUY FARM) OPERATE ALONG (D185) TII TURN LEFT INTO (R103) MAIN STREET AND TURN RIGHT INT		LEFT INTO (P145) AND TURN RIGHT INTO (P141) KARKLOOF ROAD TAXI RANK OPPOSITE HOWICK FALLS GARRAGE.		
	ALTERNATIVE R	ROUTE.				
	FROM BELL STI RESERVE WEST	REET TAXI RANK TURN LEFT INTO (R103) MAIN STREET AND F (GUY FARM).	THEN C	OPERATE AS PER FORWARD ROUTE BACK TO KARKLOOF		
	RETURN ROUTE	Ξ.				
		OF RESERVE WEST (GUY FARM) OPERATE ALONG (D815) TU IEN OPERATE AS PER ROUTE (9) TO BELL STREET TAXI RAM		T INTO (P165) CURRYS POST ROAD TURN LEFT INTO (R103) MAIN		
12.3	22068A22068A00	0051242 - HOWICK TO DARGLE OLD POLICE STATION:				
		STREET TAXI RANK PROCEED STRAIGHT CROSS BELL STRE ROUTE BACK TO DARGLE OLD POLICE STATION (KAMU).	ET AND	TURN LEFT INTO (R103) MAIN STREET AND THEN OPERATE AS		
	ENTRANCE TO (AND THEN TURI AND TURN LEFT	(D666), FINCHLY NURSEY, SALGADES FARM, (D17), DARGLE N RIGHT INTO (R103) PASS LIONS RIVER CATTLE SALE YARI	SUÝPLY D, THOK LINK, LI	RGLE ROAD AND THEN PASS THE FOLLOWING LOCATIONS: 'STORE, LIONS RIVER POLO GROUND, HEBRON HAVEN TURN OFF ANS STORE, LIONS RIVER CEMENTERY, MANDELA MANUMENT EMAC TIMBERS, SUNFIELD, ROMAN CATHOLIC CHURCH, MINI IOCEED TO SOMME TAXI RANK.		

	transport Department: Transport Province of KwaZulu-Natal		GAZETTE LGKZNG35-2023-NOV REGION: ALL	
1)	Application Number: APP0166055	2)	Gazette Number: LGKZNG35-2023-NOV	
3)	Applicant: NC NDABA ID NO. 3810260231088 Association: BULWER & DONNYBROOK TAXI ASSOCIATION	4)	Applicant Address: P O BOX 108 DONNYBROOK KWAZULU NATAL 3237	
5)	Existing Licence Holder: NOT APPLICABLE ID NO. NOT APPLICABLE	6)	Existing Licence Holder Address: NOT APPLICABLE	
7)	Type of application: NEW OPERATING LICENCE	8)	Operating Licence Number: LGKZN0503000758	
9)	Vehicle Type: MINIBUS	10)	1 X 15 (SEATED) + 0 (STANDING)	
11)	Region: HARRY GWALA			
	INBOUND FROM: BULWER, ROUTE - PASSING: D782,MR23, MR7, MOSES MABHIDA (EDENDALE) ROAD, ARCHIE GUMEDE (NEWPORT) ROAD, GLAD MANZI (MURRAY) ROAD, CB DOWNES, MARKET, N3, M13, OLD MAIN ROAD, CROMPTON ROAD, M13, N3 TO DURBAN. OUTBOUND: FROM: DURBAN ROUTE - PASSING: N3, MARKET ROAD, CB DOWNES, GLADYS MANZI (MURRAY)ROAD, ARCHIE GUMEDE (NEWPRT), MOSES MAB (EDENDALE) ROAD, MR7, MR23,D782 TO BULWER. RESTRICTIONS:			
	IN PINETOWN, ONLY OFF-LOADING OF PASSENGERS IS PERMITTED.	THE LOADING	OF PASSENGERS IN PINETOWN IS NOT PERMITTED.	
12.2	2206L022069U10051149 - BULWER TO IXOPO. INBOUND FROM: BULWER ROUTE - PASSING: MR7, MR23 TO IXOPO. OUTBOUND FROM: IXOPO ROUTE - PASSING: MR23,MR7 TO BULWER			
12.3	2206L02202B910051150 - BULWER TO UNDERBERG INBOUND FROM: BULWER ROUTE - PASSING: MR7.P126 TO UNDERBE	ERG.		
	OUTBOUND FROM: UNDERBERG ROUTE - PASSING: P126,MR7 TO BU	LWER.		
12.4	22068T2100H300051144 - BULWER TO PIETERMARITZBURG. INBOUND: FROM BULWER. ROUTE: MR7. MOSES MABHIDA (EDENDALE) ROAD, LANGALIBALELE STREET TO BAVERSTOCK TAXI TERMINAL-OFF PINE/HAVELOCK (KO OUTBOUND: FROM BAVERSTOCK TAXI TERMINAL-OFF PINE/HAVELOC ROUTE -PASSING: HAVELOCK STREET.PINE STREET.MOSES MABHID	0037). CK (KPC0037).		

-

		transport Department: Transport Province of KwaZulu-Natal		GAZETTE LGKZNG35-2023-NOV REGION: ALL	
1)	Application Nur	nber: APP0166618	2)	Gazette Number: LGKZNG35-2023-NOV	
3)	Applicant: SP N ID NO. 74091656	DLANGISA	4)	Applicant Address: PO BOX 497 CRAIGHTON	
5)	Existing Licenc ID NO. NOT APP	e Holder: NOT APPLICABLE °LICABLE	6)	3263 Existing Licence Holder Address: NOT APPLICABLE	
7)	Type of applicat	tion: NEW OPERATING LICENCE	8)	Operating Licence Number: LGKZN0503000354	
7) 9)	Vehicle Type: M		8) 10)	1 X 9-16 (SEATED) + 0 (STANDING)	
11)	Region: HARRY		10)		
, 12.1	22068T22068T00	0051145 - DONNYBROOK TO PIETERMARITZBURG			
	INBOUND				
	FROM: DONNYE	ROOK, ROUTE - PASSING: (MR23), MR7, MOSES MAI MARITZ STREET, HAVELOCK STREET TO BAVERSTO	BHIDA (EDENDAL DCK TAXI TERMIN	LE) ROAD, LANGALIBALELE (LONGMARKET) STREET,RETIEF IAL-OFF PINE/HAVELOCK (KPC0037).	
		DOCK TAXI TERMINAL-OFF PINE/HAVELOCK (KPC00. DAD, MR7, (MR23) TO DONNYBROOK.	37), ROUTE - PAS	SING:HAVELOCK STREET, PINE STREET, MOSES MABHIDA	
12.2	2206L021004R00	0051147 - BULWER TO DURBAN			
		I: BULWER, ROUTE - PASSING: D782,MR23, MR7, MO Y) ROAD, CB DOWNES, MARKET, N3, M13, OLD MAIN		EDENDALE) ROAD, ARCHIE GUMEDE (NEWPORT) ROAD, GLADYS ON ROAD, M13, N3 TO DURBAN.	
	OUTBOUND:				
	FROM: DURBAN ROUTE - PASSING: N3, MARKET ROAD, CB DOWNES, GLADYS MANZI (MURRAY)ROAD, ARCHIE GUMEDE (NEWPRT), MOSES MABHIDA (EDENDALE) ROAD, MR7, MR23,D782 TO BULWER.				
	RESTRICTIONS				
	_		D. THE LOADING	OF PASSENGERS IN PINETOWN IS NOT PERMITTED.	
12.3	2206L022069U10	0051149 - BULWER TO IXOPO.			
	INBOUND FROM	1: BULWER ROUTE - PASSING: MR7, MR23 TO IXOPO			
		DM: IXOPO ROUTE - PASSING: MR23,MR7 TO BULWE	R.		
12.4	2206L02202B910	0051150 - BULWER TO UNDERBERG			
	INBOUND FROM	I: BULWER ROUTE - PASSING: MR7.P126 TO UNDER	BERG.		
		DM: UNDERBERG ROUTE - PASSING: P126,MR7 TO B	ULWER.		
12.5		0051152 - CENTECOW MISSION TO IXOPO.			
	TO IXOPO.	I: CENTECOW MISSION ROUTE - PASSING: D1349, D		MR23	
	OUTBOUND: FR TO CENTOCOW	OM: IXOPO ROUTE - PASSING: MR23, MR8,P427,D13 MISSION.	45,D1349		
12.6	2206SC2100H31	0051146 - CENTECOW TO PIETEMARITZBURG.			
	ROUTE - PASSI	M CENTECOW MISSION. NG: (D1349, D1345, P427, P422), MR7 MOSES MABHIE MARITZ STREET,HAVELOCK STREET TO (DESTINAT)A (EDENDALE)R TON): BAVERST(OAD,LANGALIBALELE (LONGMARKET) STREET, RETIEF OCK TAXI TERMINAL- OFF PINE/HAVELOCK (KPC0037).	
	OUTBOUND: FR ROUTE - PASSI	OM BAVERSTOCK TAXI TERMINAL-OFF PINE/HAVEL NG: HAVELOCK STREET,PINE STREET, MOSES MABI	OCK (KPC0037). HIDA (EDENDALE	:) ROAD, MR7, (P422, P427, D1345, D1349) TO CENTECOW MISSION.	
12.7	2206L022068T10	0051148 - BULWER TO HLANGANANI.			
	INBOUND: FROM ROUTE: MR23, M	/I BULWER /IR7, D1220, MR7, P419,D1208, RETURN P419, D1208,	TO HLANGANAN	l.	
		OM HLANGANANI NG: P419, MR7 D1220,RETURN D1220, MR7,MR23 TO	BUIWER		
12.8		0051151 - DONNYBROOK TO CREIGHTON.			
	INBOUND: FROM	/I DONNYBROOK NG: MR23,MR8,P246 TO CREIGHTON.			
		OM UNDERBERG NG: P246, MR8,P89,MR23 TO BULWER.			

1		transport		CAZETTE	
2		Department:		GAZETTE	
		Transport		LGKZNG35-2023-NOV	
	ALANARAN SLANE	Province of KwaZulu-Natal		REGION: ALL	
1)	Application Nu	mber: APP0163815	2)	Gazette Number: LGKZNG35-2023-NOV	
3)	Applicant: TT K ID NO. 6309160		4)	Applicant Address: PO BOX 894	
	Association: M	TUBATUBA TAXI OWNERS L&L DISTANCE ASS.		MTUBATUBA 3935	
5)	Existing Licence ID NO. 6107145	e Holder: NM KHUMALO 543085	6)	Existing Licence Holder Address: P O BOX 684 MTUBATUBA KWAZULU-NATAL KWA-ZULU NATAL 3935	
7)	Type of applica	tion: RENEWAL AND DECEASED TRANSFER	8)	Operating Licence Number: LKNKZN0113694	
9)	Vehicle Type: N		10)	1 X 15 (SEATED) + 0 (STANDING)	
11) 12.1	Region: UMKH				
12.1		0053395 - MTUBATUBA TO DURBAN.			
	TURN LEFT, ST CAN ONLY BE D TURN LEFT ON	RAIGHT EMPANGENI, TURN RIGHT TO ROAD R102, PASS E DONE) THEN JOIN M41 ROAD, PASS GATEWAY AND JOIN M	MPANGEI 4, PROCE GHT TO AI	ON RIVERVIEW ROAD, TURN RIGHT ON P237 ROAD, JOIN N2 ROAD, NI, STANGER, TONGAAT, VERULAM (DROPPING OFF PASSENGERS ED STRAIGHT TO DURBAN, TURN RIGHT ON ARGYLE STREET, LICE STREET STRAIGHT TO UMNGENI, TURN LEFT, PROCEED TO SSENGERS BETWEEN THE TWO POINTS.	
		NO PICKING UP ALONG THE ROUTE.			
	ALTERNATIVE F				
	FROM APPROVED TAXI RANK IN MTUBATUBA, TURN LEFT IN INYATHI ROAD, TURN LEFT ON RIVERVIEW ROAD, TURN RIGHT ON P237 ROAD, JOIN N2 PROCEED STRAIGHT ON FREEWAY, PASS MTHUNZINI TOLLGATE, MVOTI PLAZA, TURN LEFT ON M4 ROAD, PASS BALLITO, MHLANGA, LA LUCIA, STRAIGHT TO DURBAN, JOIN ARGYLE STREET, TURN LEFT UMNGENI ROAD, PROCEED LEOPARD ROAD, TURN RIGHT PROCEED TO WARWICK AVENUE, TURN RIGHT ALICE STREET, STRAIGHT TO UMNGENI ROAD, TURN LEFT, PROCEED ON UMNGENI ROAD, STRAIGHT TO DURBAN STATION AND RETURN.				
	ALTERNATIVE F	ROUTE.			
	LEFT, PROCEEI	D STRAIGHT PASS MTHUNZINI TOLLGATE, UMVOTI PLAZA,	TONGAA	I LEFT ON RIVERVIEW, TURN RIGHT ON P237 ROAD, JOIN N2, TURN I TOLLGATE PROCEED STRAIGHT, TURN LEFT ON ROAD R102, ENI ROAD, STRAIGHT TO DURBAN STATION AND RETURN.	
12.2		0053403 - SOMKHELE TAXI RANK TO MTUBATUBA TAXI RAN			
	SCHOOL, MGEZ RANK AND RET	ZA, NKWALINI, MDOLOMBA, NINELA MANYAMFO, THANDAN URN.	ANI STOR	JBA, PROCEED STRAIGHT TO ROAD P235/1, PASS MGWAZENI E, ZAKHE BOTTLE STORE, MASUKU DIRECT TO MTUBATUBA TAXI	
12.3		0053405 - RIVERVIEW TAXI RANK TO MTUBATUBA TAXI RAI			
		ED TAXI RANK IN RIVERVIEW TO APPROVED TAXI RANK IN CT TO MTUBATUBA TAXI RANK AND RETURN.	I MTUBAT	UBA, PROCEED ON RIVERVIEW ROAD, PASS MTUBATUBA PRIMARY	
12.4	2207442207440	0053407 - KWAMSANE TAXI RANK TO MTUBATUBA TAXI RA	NK		
	FROM APPROVED TAXI RANK IN MTUBATUBA TO APPROVED TAXI RANK IN KWAMSANE TOWNSHIP FROM MTUBATUBA TAXI RANK, TURN LEFT ON INYATHI ROAD, TURN LEFT ON RIVERVIEW ROAD, THEN TURN RIGHT ON ROAD P237, TURN LEFT ON N2 ROAD PASS FOUR OF US, MKHONZA, EGUGULETHU SUPERMARKET KWAMKHONZA, TURN TO THE TAXI RANK AND RETURN NO RESTRICTION ON PICK UP AND DROP PASSENGERS.				
12.5		0053408 - MTUBATUBATO DURBAN.			
	1. FROM APPROVED TAXI RANK IN MTUBATUBA, TURN LEFT ON INYATHI ROAD, LEFT ON RIVERVIEW ROAD, TURN RIGHT ON P237 ROAD, JOIN N2 ROAD, TURN LEFT, STRAIGHT EMPANGENI, TURN RIGHT TO ROAD R102, PASS EMPANGENI, STANGER, TONGAAT, VERULAM (DROPPING OFF PASSENGERS CAN ONLY BE DONE) THAN JOIN M41 ROAD, PASS GATEWAY AND JOIN M4, PROCEED STRAIGHT TO DURBAN, TURN RIGHT ON ARGYLE STREET, TURN LEFT ON UMNGENI ROAD, PROCEED TO LEOPARD ROAD, TURN RIGHT TO ALICE STREET STRAIGHT TO UMNGENI, TURN LEFT, PROCEED TO UMNGENI ROAD, STRAIGHT TO DURBAN STATION AND RETURN NO IMMEDIATE PASSENGERS BETWEEN THE TWO POINTS.				
	RESTRICTIONS	: NO PICKING UP ALONG THE ROUTE.			
	ALTERNATIVE F	ROUTE.			
	FROM APPROVED TAXI RANK IN MTUBATUBA, TURN LEFT IN INYATHI ROAD, TURN LEFT ON RIVERVIEW ROAD, TURN RIGHT ON P237 ROAD, JOIN N2, PROCEED STRAIGHT ON FREEWAY, PASS MTHUNZINI TOLLGATE, MVOTI PLAZA, TURN LEFT ON M4 ROAD, PASS BALLITO, MHLANGA, LALUCIA, STRAIGHT TO DURBAN, JOIN ARGYLE STREET, TURN LEFT UMNGENI ROAD, PROCEED LEOPARD ROAD, TURN RIGHT PROCEED TO WARWICK AVENUE, TURN RIGHT ALICE STREET, STRAIGHT TO UMNGENI ROAD, TURN LEFT, PROCEED ON UMNGENI ROAD, STRAIGHT TO DURBAN STATION AND RETURN.				
	ALTERNATIVE F	ROUTE.			
	LEFT, PROCEEI	D STRAIGHT PASS MTHUNZINI TOLLGATE, UMVOTI PLAZA,	TONGATI	I LEFT ON RIVERVIEW, TURN RIGHT ON P237 ROAD, JOIN N2, TURN HI TOLLGATE PROCEED STRAIGHT, TURN LEFT ON ROAD R102, ENI ROAD, STRAIGHT TO DURBAN STATION AND RETURN.	
L		IG OF PASSENGERS IS ALLOWED.			
12.6					
	EMPANGENI, JO			RANK IN MTUBATUBA, PASS NKUNDUSI, QAKWINI, MFEKAYI, ROAD P237, NQIMULANE, TURN RIGHT ON JOHN ROSS HIGHWAY,	



transport Department: Transport Province of KwaZulu-Natal

GAZETTE

LGKZNG35-2023-NOV

REGION: ALL

12.7 22074422074400053418 - NTONDWENI TAXI RANK TO MTUBATUBA TAXI RANK.

	FROM APPROVED TAXI RANK NTONDWENI TO APPROVED TAXI RANK IN MTUBTUBA PASS ZAMANI STORE ON ROAD D495, DUMA SCHOOL, MEYIWA,
	BUTHELEZI, HLAZANE, SIKOTHINI STORE, NDIMANDE HIGH SCHOOL, WOZA STORE, EMBONGOLWENI AND KOIN RAOD D1913 TURN RIGHT PASS
	KHULEKANI STORE, NDIMANDE BRIDGE, SEBENZANATHI TEA ROOM, MANZAMNANDI SCHOOL, KHULEKANI STORE , NDIMANDE BRIDGE,
	SEBENZANATHI TEA ROOM, MANZAMNANDI SCHOOL, MBONGWENI SCHOOL, BHEKUMUSA CHURCH , QEDUMONA STORE, EZAGILENI, EMGANWINI
	EMKHUHLWINI, CROSS IHLAZANE RIVER STRAIGH TO JOIN N2 ROAD AND TURN RIGHT AT KWASQUMBE INTERSECTION THEN LEFT AT NKODIBE
	INTERSECTION TO JOIN ROAD P235/1DIRECT TO MTUBATUBA TAXI RANK.
12.8	22074422074400053421 - 25. FROM TAXI RANK IN BHEKAMANDLA TO TAXI RANK IN MTUBATUBA.
	FROM APPROVED TAXI RANK IN BHEKAMANDLA TO APPROVED TAXI RANK IN MTUBATUBA, PASS MDUNGANDLOVU, ZAMOKUHLE BAR,
	KWANQIMULANE, TURN RIGHT ON N2, VIA EMASUNDWINI, MANGENEHLATHINI, KWAMKHONO, GO STRAIGHT AND TURN LEFT TO JOIN ROAD P235/1, HEADING TO MTUBATUBA DIRECT TO MTUBATUBA TAXI RANK AND RETURN.

	transport Department: Transport Province of KwaZulu-Natal		GAZETTE LGKZNG35-2023-NOV REGION: ALL
1)	Application Number: APP0164057	2)	Gazette Number: LGKZNG35-2023-NOV
3)	Applicant: PF DLUDLA ID NO. 7410090311089 Association: MELMOTH TRANSPORT OWNERS ASSOCIATION	4)	Applicant Address: P O BOX 697 MELMOTH 3835
5)	Existing Licence Holder: DR DLUDLA ID NO. 6806105696086	6)	Existing Licence Holder Address: PO BOX 467 MELMOTH 3835
7)	Type of application: DECEASED TRANSFER AND NEW OPERAT LICENCE	'ING 8)	Operating Licence Number: LGKZN0703000055
9)	Vehicle Type: MINIBUS	10)	1 X 15 (SEATED) + 0 (STANDING)
11)	Region: KING CETSHWAYO		
12.1	2206Y421004R10049024 - MELMOTH TO BABANANGO FROM MELMOTH TAXI RANK TO VICTORIA STREET, TURN RIGHT TO F ROUTE.	R66 LEFT INTO	R68 TO BABANANGO TAXI RANK, RETURN ALONG THE SAME
12.2	2100DG2100DG0049025 - MELMOTH TO EMPANGENI FROM MELMOTH TAXI RANK TURN RIGHT TO VICTORIA STREET TURI TURN BACK ALONG BIYELA STREET, THEN TURN RIGHT TO R34 THE MELMOTH TAXI RANK, RETURN ON THE SAME ROUTE.		
12.3	2100DG21005H10049026 - MELMOTH TO ESHOWE FROM MELMOTH TAXI RANK TURN RIGHT TO VICTORIA STREET, TUR RANK RETURN ON THE SAME ROUTE.	N LEFT TO R6	6 AND PROCEED RIGHT TO OSBORNE ROAD TO ESHOWE TAXI
12.4	2100DG2100LA10049027 - MELMOTH TO ULUNDI /MAHLABATHINI: FROM MELMOTH TAXI RANK TURN TO VICTORIA STREET, AND TURN TURN LEFT UDLOKO ROAD FOR DROP OFF AND BACK R66 AND PROC RANK AND RETURN TO MELMOTH TAXI RANK RETURN ON THE SAME	CEED AND TUP	
12.5	2100DG21004R10049030 - MELMOTH TO DURBAN FROM MELMOTH TAXI RANK AND TURN RIGHT TO VICTORIA STREET ARGYLE ROAD AND LEFT TO UMNGENI ROAD TO LEOPOLD STREET / TO ALBERT STREET, AND RIGHT TO UMNGENI ROAD INTO CRABBE S SAME ROUTE. RESTRICTION ROUTE NO 7 "NO PICKING UP OF PASSENGERS ON LEG	AND TURN RIG TREET LEFT IN OPOLD STREE	HT TO WARWICK AVENUE AND TURN RIGHT TO ALICE STREET AND NTO OSBORNE STREET TAXI RANK DURBAN RETURN ALONG THE T, WARWICK AVENUE AND ALICE STREET
	FROM MELMOTH TAXI RANK TURN RIGHT TO VICTORIA STREET AND TO M74 AND TURN LEFT TO KING SHAKA AND TURN LEFT TO GLEDH TURN RIGHT TO R74 AND PROCEED AND TURN LEFT TO N2 PROCEEI UMNGENI AND TURN RIGHT TO LEOPOLD STREET TO BEREA AND RE	ow Milling Re D and Turn C	OAD FOR DROP OFF.CONTINUE AND TUREN LEFT TO R102AND IFF TO M4 TO AGYRLE ROAD AND PROCEED AND TURN LEFT TO
	FROM MELMOTH TAXI RANK TURN RIGHT TO VICTORIA STREET AND RIGHT TO M74 AND TURN RIGHT M25 TO MALANDELA ROAD TURN LE AROUND BACK TO MALANDELA ROAD AND PROCEED RO R102 TO UM	FT TO JABULA	ROAD TO KWAMASHU MENS HOSTEL DROP AND TURN AND TURN
12.6	2100DG2209QU10049032 - MELMOTH TO MANDENI FROM MELMOTH TAXI RANK TURN RIGHT TO VICTORIA STREET AND P265 AND PROCEED TO ROAD NO 459 TO MANDENI TAXI RANK AND F		
12.7	2100DG21005H10049028 - MELMOTH TO DENNY DALTON. FROM MELMOTH TAXI RANK TO VICTORIA STREET, AND TURN RIGHT		
	DROP AND RETURN TO MELMOTH RANK, RETURN ON THE SAME ROL		EED TO R34 TURN RIGHT TO P314 DENNIT DALTON RAINE FICK AND
12.8	2100DG2100NE10049029 - MELMOTH TO NOUTHU FROM MELMOTH TAXI RANK AND RIGHT TO VICTORIA STREET PROC DROP AND REURN TO MELMOTH TAXI RANK, RETURN ON THE SAME		N LEFT TO R68 AND PROCEED TO NQUTHU TAXI RANK PICK AND
12.9	2206Y42206Y400054621 - MELMOTH TO EKUTHULENI FROM MELMOTH TAXI RANK TURN RIGHT TO VICTORIA STREET TUR KWAMAGWAZA MISSION DIRECT AND RETURN	N LEFT TO R6	6 PROCEED TO FONTEIN CAFÉ TURN TO R395 AND PROCEED TO
12.10	2206Y42100DG00054622 - MELMOTH TO ST MARY'S HOSPITAL / KWAN FROM MELMOTH TAXI RANK TURN RIGHT TO VICTORIA STREET TURI DIRECT AND RETURN.		
12.11		N LEFT TO R66	
12.12			
12.13	2206Y42206Y400054625 - MELMOTH TO MAKHASANENI: FROM MELMOTH TAXI RANK TURN RIGHT TO VICTORIA STREET TURI DIRECT AND RETURN	N LEFT TO R66	PROCEED TURN LEFT TO D477 TO MAKHASANENI /HLABATHINI
12.14	2206Y42206Y400054626 - MELMOTH TO NJOMELWANA FROM MELMOTH TAXI RANK TURN RIGHT TO VICTORIA STREET TURI AND NGENANGANI STORE DIRECT AND RETURN.	N LEFT TO R66	/R34 PROCEED AND TURN RIGHT TO D256 PROCEED TO NDLOVU
12.15	2206Y42206Y400054627 - MELMOTH TO NDUNDULU/ NKWALINI: FROM MELMOTH TAXI RANK TURN TO VICTORIA STREET TURN TO RE RETURN.	66/R34 PROCE	ED STRAIGHT TO NDUNDULU/ NKWALINI STORES DIRECT AND
12.16	2206Y42206Y400054628 - MELMOTH TO NKWENKWE MISSION / OHAW FROM MELOTH TAXI RANK TURN RIGHT TO VICTORIA STREET TURN TURN RIGHT TO D1577 AND PROCEED ST PAUL'S - NKWENKWE MISS	LEFT TO R66/F	34 PROCEED AND TURN LEFT TO P534 VIA NDABAZENSANGU AND
12.17	2206Y42206Y400054629 - MELMOTH TO BHONKOLO NOMPONJWANA FROM MELMOTH TAXI RANK TURN RIGHT TO VICTORIA STREET TURI AND NGENANGANI STORE DIRECT AND RETURN.	N LEFT TO R66	



		transport Department: Transport Province of KwaZulu-Natal		GAZETTE LGKZNG35-2023-NOV REGION: ALL
1)	Application Nur	nber: APP0164156	2)	Gazette Number: LGKZNG35-2023-NOV
3)	Applicant: B SIN ID NO. 51081054 Association: IN		4)	Applicant Address: P O BOX 82402 EMPANGENI 3880
5)	Existing Licenc ID NO. NOT APP	e Holder: NOT APPLICABLE PLICABLE	6)	Existing Licence Holder Address: NOT APPLICABLE
7)	Type of applicat	tion: NEW OPERATING LICENCE	8)	Operating Licence Number: LGKZN0703001226
9)	Vehicle Type: M	IINIBUS	10)	1 X 13 (SEATED) + 0 (STANDING)
11)	Region: KING C	ETSHWAYO		
12.1		0053172 - CHARTER SERVICE I TAXI RANK TO POINT WITHIN THE PROVINCE OF	KZN. NO PICKING	UP OR SETTING DOWN OF PASSENGERS EN ROUTE.
12.2		0053135 - NSELENI TO MTUBATUBA ANK TURN LEFT INTO N2, PROCEED ALONG N2 A	ND TURN RIGHT IN	ITO R102 & PROCEED TO MTUBATUBA TAXI RANK AND RETURN.
12.3		10053137 - NSELENI TO MKUZE N2, PROCEED ALONG N2, TURN LEFT INTO MKHU2		PETI IDN
12.4	2207W32100DX1 NSELENI TAXI R EMPANGENI RA EMPANGENI RA	10053139 - NSELENI TO EMPANGENI YANK TO EMPANGENI TURN RIGHT JOINING N2 SC IL, TURN LEFT TO MAIN ROAD THEN TURN RIGHT	OUTH DRIVING TO E	RETURN. EMPANGENI RAIL, TURN RIGHT LEAVING N2 TO R34 ROAD TO R ROAD, LEAVE TANNER ROAD STRAIGHT TO THE TAXI RANK AT , TURN LEFT JOINING MAXWELL STREET, TURN LEFT TO

		transport Department: Transport Province of KwaZulu-Natal		GAZETTE LGKZNG35-2023-NOV REGION: ALL	
1)	Application Nun	nber: APP0161683	2)	Gazette Number: LGKZNG35-2023-NOV	
3)	Applicant: SW E ID NO. 80060555 Association: TH		4)	Applicant Address: P O BOX 2175 EMPANGENI 3880	
5)	Existing Licence ID NO. NOT APF	e Holder: NOT APPLICABLE LICABLE	6)	Existing Licence Holder Address: NOT APPLICABLE	
7)	Type of applicat	ion: NEW OPERATING LICENCE	8)	Operating Licence Number: NOTAVAILABLE	
9)	Vehicle Type: M	INIBUS	10)	1 X 15 (SEATED) + 0 (STANDING)	
11)	Region: KING C	ETSHWAYO			
12.1	FROM DONDOTI PICK UP AND DF	054668 - DONDOTHA TO MTUBATUBA HA TAXI RANK, ALONG WITH GRAVEL ROAD TO NKANYEZ ROP OFF PASSENGERS, SHWASHWENI STORE, PICK AND IOIN N2 NORTH, STRAIGHT TO MTUBATUBA AND BACK O	DROP OFF		
12.2	FROM DONDOTI GRAVEL ROAD, INTERSECTION	PASS THANDAZA STORE, PICK UP AND DROP OFF PASS	ENGERS, P	HU SCHOOL, PICK UP AND DROP OFF PASSENGERS, ALONG ROCEED TO KWAMBONAMBI VILLAGE AND ENTER TO N2 AT TO NSELENI AND RICHARDS BAY INTERSECTION, TURN TO	
12.3	FROM PHATHAN GRAVEL ROAD,		NGERS, CR	DROP OFF PASSENGERS AT DONDOTHA TAXI RANK, ALONG WITH OSS TO NSELENI TOWNSHIP, PASS NSELENI TAXI RANK,	
12.4	2207XJ2207XJ00054695 - EFUYENI TO EMPANGENI FROM EFUYENI WARD 13 VILLAGE TO EMPANGENI LOT 63 RANK, PASS MAKHWEZINI STORE, PICK UP AND DROP OFF PASSENGERS, SHAYAMOYA VILLAGE, PICK UP AND DROP OFF PASSENGERS, NTUTHUNGA VILLAGE, DONDOTHA TAXI RANK, PICK UP AND DROP OFF PASSENGERS AND BACK AT THE SAME ROUTE LOAD.				
12.5	FROM PHATHAN AND DROP OFF		PASSENGE	K UP AND DROP OFF PASSENGERS, BHUBHUBHU SCHOOL, PICK RS, ZONZA, PICK UP AND DROP OFF ALONG WIOTH OLD T 63 TAXI RANK, BACK WITH SAME ROUTE WITH LOAD.	
12.6	FROM PHATHAN AND DROP OFF		PASSENGE	CK UP AND DROP OFF PASSENGERS, BHUBHUBHU SCHOOL, PICK RS, ZONZA, PICK UP AND DROP OFF ALONG WIOTH OLD T 63 TAXI RANK, BACK WITH SAME ROUTE WITH LOAD.	

	transport Department: Transport Province of KwaZulu-Natal		GAZETTE LGKZNG35-2023-NOV REGION: ALL			
1)	Application Number: APP0161684	2)	Gazette Number: LGKZNG35-2023-NOV			
3)	Applicant: SW BHENGU ID NO. 8006055553084 Association: THEMBALABATHETHWA TAXI ASSOCIATION	4)	Applicant Address: P O BOX 2175 EMPANGENI 3880			
5)	Existing Licence Holder: NOT APPLICABLE ID NO. NOT APPLICABLE	6)	Existing Licence Holder Address: NOT APPLICABLE			
7)	Type of application: NEW OPERATING LICENCE	8)	Operating Licence Number: NOTAVAILABLE			
ý 9)	Vehicle Type: MINIBUS	10)	1 X 15 (SEATED) + 0 (STANDING)			
11)	Region: KING CETSHWAYO	,				
12.1	2207XJ22074410054668 - DONDOTHA TO MTUBATUBA FROM DONDOTHA TAXI RANK, ALONG WITH GRAVEL ROAD TO NKAI PICK UP AND DROP OFF PASSENGERS, SHWASHWENI STORE, PICK PASSENGERS, JOIN N2 NORTH, STRAIGHT TO MTUBATUBA AND BAC	AND DROP OF	PASSENGERS, CINCI STORE, PICK UP AND DROP OFF			
12.2	2207XJ2207W300054694 - DONDOTHA TO RICHARDS BAY FROM DONDOTHA TAXI RANK TO RICHARDS BAY CBD TAXI RANK, P GRAVEL ROAD, PASS THANDAZA STORE, PICK UP AND DROP OFF P INTERSECTION OF MTUBATUBA AND SLOVO VILLAGE AND EMPANG RICHARDS BAY TAXI RANK, PICK UP AND DROP OFF PASSENGERS.	ASSENGERS, P	ROCEED TO KWAMBONAMBI VILLAGE AND ENTER TO N2 AT			
12.3	2207XJ2207W300054698 - PHATHANE TO RICHARDS BAY FROM PHATHANE STORE TO RICHARDSBAY, PASS NKANYEZI STOR GRAVEL ROAD, PASS LAMULA VILLAGE, PICK UP AND DROP OFF PA STRAIGHT TO RICHARDSBAY RANK AND BACK ON THE SAME ROUTI	SSENGERS, CR				
12.4	2207XJ2207XJ00054695 - EFUYENI TO EMPANGENI FROM EFUYENI WARD 13 VILLAGE TO EMPANGENI LOT 63 RANK, PASS MAKHWEZINI STORE, PICK UP AND DROP OFF PASSENGERS, SHAYAMOYA VILLAGE, PICK UP AND DROP OFF PASSENGERS, NTUTHUNGA VILLAGE, DONDOTHA TAXI RANK, PICK UP AND DROP OFF PASSENGERS AND BACK AT THE SAME ROUTE LOAD.					
12.5	2207XJ2207XJ00054696 - PHATHANE TO EMPANGENI FROM PHATHANE STORE TO EMPANGENI LOT 63 RANK, VIA NKANYI AND DROP OFF PASSENGERS, MBABE STORE, PICK UP AND DROP (MTUBATUBA GRAVEL ROAD TO MABHUYENI STORE, STRAIGHT TO E	OFF PASSENGE	RS, ZONZA, PICK UP AND DROP OFF ALONG WIOTH OLD			
12.6	2207XJ2207XJ00054697 - PHATHANE TO EMPANGENI FROM PHATHANE STORE TO EMPANGENI LOT 63 RANK, PASS NKAN AND DROP OFF PASSENGERS, MBABE STORE, PICK UP AND DROP 0 MTUBATUBA GRAVEL ROAD TO MABHUYENI STORE, STRAIGHT TO E	OFF PASSENGE	RS, ZONZA, PICK UP AND DROP OFF ALONG WIOTH OLD			

		transport Department: Transport Province of KwaZulu-Natal		GAZETTE LGKZNG35-2023-NOV REGION: ALL	
1)	Application Nun	nber: APP0161686	2)	Gazette Number: LGKZNG35-2023-NOV	
3)	Applicant: MN K ID NO. 76110553 Association: TH		4)	Applicant Address: P O BOX 1154 EMPANGENI 3880	
5)	Existing Licence ID NO. NOT APF	e Holder: NOT APPLICABLE LICABLE	6)	Existing Licence Holder Address: NOT APPLICABLE	
7)	Type of applicat	ion: NEW OPERATING LICENCE	8)	Operating Licence Number: NOTAVAILABLE	
9)	Vehicle Type: M	INIBUS	10)	1 X 15 (SEATED) + 0 (STANDING)	
11)	Region: KING C	ETSHWAYO			
12.1	FROM DONDOTI PICK UP AND DF	054668 - DONDOTHA TO MTUBATUBA HA TAXI RANK, ALONG WITH GRAVEL ROAD TO NKANYEZ ROP OFF PASSENGERS, SHWASHWENI STORE, PICK ANE IOIN N2 NORTH, STRAIGHT TO MTUBATUBA AND BACK O	DROP OFF		
12.2	FROM DONDOTI GRAVEL ROAD, INTERSECTION	PASS THANDAZA STORE, PICK UP AND DROP OFF PASS	ENGERS, P	HU SCHOOL, PICK UP AND DROP OFF PASSENGERS, ALONG ROCEED TO KWAMBONAMBI VILLAGE AND ENTER TO N2 AT TO NSELENI AND RICHARDS BAY INTERSECTION, TURN TO	
12.3	FROM PHATHAN GRAVEL ROAD,		NGERS, CR	DROP OFF PASSENGERS AT DONDOTHA TAXI RANK, ALONG WITH OSS TO NSELENI TOWNSHIP, PASS NSELENI TAXI RANK,	
12.4	2207XJ2207XJ00054695 - EFUYENI TO EMPANGENI FROM EFUYENI WARD 13 VILLAGE TO EMPANGENI LOT 63 RANK, PASS MAKHWEZINI STORE, PICK UP AND DROP OFF PASSENGERS, SHAYAMOYA VILLAGE, PICK UP AND DROP OFF PASSENGERS, NTUTHUNGA VILLAGE, DONDOTHA TAXI RANK, PICK UP AND DROP OFF PASSENGERS AND BACK AT THE SAME ROUTE LOAD.				
12.5	FROM PHATHAN AND DROP OFF	1054696 - PHATHANE TO EMPANGENI LE STORE TO EMPANGENI LOT 63 RANK, VIA NKANYEZI S PASSENGERS, MBABE STORE, PICK UP AND DROP OFF AVEL ROAD TO MABHUYENI STORE, STRAIGHT TO EMP/	PASSENGE		
12.6	FROM PHATHAN AND DROP OFF	1054697 - PHATHANE TO EMPANGENI LE STORE TO EMPANGENI LOT 63 RANK, PASS NKANYEZ PASSENGERS, MBABE STORE, PICK UP AND DROP OFF LAVEL ROAD TO MABHUYENI STORE, STRAIGHT TO EMP/	PASSENGE		

		transport Department: Transport Province of KwaZulu-Natal		GAZETTE LGKZNG35-2023-NOV REGION: ALL	
1)	Application Nun	nber: APP0161687	2)	Gazette Number: LGKZNG35-2023-NOV	
3)	Applicant: VS M ID NO. 64043054 Association: TH		4)	Applicant Address: P O BOX 799 EMPANGENI 3880	
5)	Existing Licence ID NO. NOT APP	e Holder: NOT APPLICABLE ² LICABLE	6)	Existing Licence Holder Address: NOT APPLICABLE	
7)	Type of applicat	tion: NEW OPERATING LICENCE	8)	Operating Licence Number: NOTAVAILABLE	
9)	Vehicle Type: M	INIBUS	10)	1 X 15 (SEATED) + 0 (STANDING)	
11)	Region: KING C	ETSHWAYO			
12.1	FROM DONDOTH PICK UP AND DF	1054668 - DONDOTHA TO MTUBATUBA HA TAXI RANK, ALONG WITH GRAVEL ROAD TO NKANYEZ ROP OFF PASSENGERS, SHWASHWENI STORE, PICK AND IOIN N2 NORTH, STRAIGHT TO MTUBATUBA AND BACK OI	DROP OF		
12.2	FROM DONDOTH GRAVEL ROAD, INTERSECTION	PASS THANDAZA STORE, PICK UP AND DROP OFF PASSE	ENGERS, P	HU SCHOOL, PICK UP AND DROP OFF PASSENGERS, ALONG ROCEED TO KWAMBONAMBI VILLAGE AND ENTER TO N2 AT TO NSELENI AND RICHARDS BAY INTERSECTION, TURN TO	
12.3	FROM PHATHAN GRAVEL ROAD,	0054698 - PHATHANE TO RICHARDS BAY LE STORE TO RICHARDSBAY, PASS NKANYEZI STORE, PI PASS LAMULA VILLAGE, PICK UP AND DROP OFF PASSE ICHARDSBAY RANK AND BACK ON THE SAME ROUTE WIT	NGERS, CR	DROP OFF PASSENGERS AT DONDOTHA TAXI RANK, ALONG WITH OSS TO NSELENI TOWNSHIP, PASS NSELENI TAXI RANK,	
12.4	2207XJ2207XJ00054695 - EFUYENI TO EMPANGENI FROM EFUYENI WARD 13 VILLAGE TO EMPANGENI LOT 63 RANK, PASS MAKHWEZINI STORE, PICK UP AND DROP OFF PASSENGERS, SHAYAMOYA VILLAGE, PICK UP AND DROP OFF PASSENGERS, NTUTHUNGA VILLAGE, DONDOTHA TAXI RANK, PICK UP AND DROP OFF PASSENGERS AND BACK AT THE SAME ROUTE LOAD.				
12.5	FROM PHATHAN AND DROP OFF	1054696 - PHATHANE TO EMPANGENI LE STORE TO EMPANGENI LOT 63 RANK, VIA NKANYEZI S PASSENGERS, MBABE STORE, PICK UP AND DROP OFF F RAVEL ROAD TO MABHUYENI STORE, STRAIGHT TO EMPA	PASSENGE		
12.6	FROM PHATHAN AND DROP OFF	1054697 - PHATHANE TO EMPANGENI LE STORE TO EMPANGENI LOT 63 RANK, PASS NKANYEZI PASSENGERS, MBABE STORE, PICK UP AND DROP OFF F RAVEL ROAD TO MABHUYENI STORE, STRAIGHT TO EMPA	PASSENGE		

		transport Department: Transport Province of KwaZulu-Natal		GAZETTE LGKZNG35-2023-NOV REGION: ALL	
1)	Application Nun	nber: APP0161700	2)	Gazette Number: LGKZNG35-2023-NOV	
3)	Applicant: F MC ID NO. 52030356 Association: TH		4)	Applicant Address: P O BOX 4649 EMPANGENI 3880	
5)	Existing Licence ID NO. NOT APF	e Holder: NOT APPLICABLE PLICABLE	6)	Existing Licence Holder Address: NOT APPLICABLE	
7)	Type of applicat	ion: NEW OPERATING LICENCE	8)	Operating Licence Number: NOTAVAILABLE	
9)	Vehicle Type: M	INIBUS	10)	1 X 15 (SEATED) + 0 (STANDING)	
11)	Region: KING C	ETSHWAYO			
12.1	FROM DONDOTI PICK UP AND DF	054668 - DONDOTHA TO MTUBATUBA HA TAXI RANK, ALONG WITH GRAVEL ROAD TO NKANYE ROP OFF PASSENGERS, SHWASHWENI STORE, PICK ANI IOIN N2 NORTH, STRAIGHT TO MTUBATUBA AND BACK (D DROP OFF		
12.2	FROM DONDOTI GRAVEL ROAD, INTERSECTION	PASS THANDAZA STORE, PICK UP AND DROP OFF PASS	SENGERS, PI	IU SCHOOL, PICK UP AND DROP OFF PASSENGERS, ALONG ROCEED TO KWAMBONAMBI VILLAGE AND ENTER TO N2 AT TO NSELENI AND RICHARDS BAY INTERSECTION, TURN TO	
12.3	FROM PHATHAN GRAVEL ROAD,		ENGERS, CR	DROP OFF PASSENGERS AT DONDOTHA TAXI RANK, ALONG WITH OSS TO NSELENI TOWNSHIP, PASS NSELENI TAXI RANK,	
12.4	2207XJ2207XJ00054695 - EFUYENI TO EMPANGENI FROM EFUYENI WARD 13 VILLAGE TO EMPANGENI LOT 63 RANK, PASS MAKHWEZINI STORE, PICK UP AND DROP OFF PASSENGERS, SHAYAMOYA VILLAGE, PICK UP AND DROP OFF PASSENGERS, NTUTHUNGA VILLAGE, DONDOTHA TAXI RANK, PICK UP AND DROP OFF PASSENGERS AND BACK AT THE SAME ROUTE LOAD.				
12.5	FROM PHATHAN AND DROP OFF		PASSENGE	K UP AND DROP OFF PASSENGERS, BHUBHUBHU SCHOOL, PICK RS, ZONZA, PICK UP AND DROP OFF ALONG WIOTH OLD T 63 TAXI RANK, BACK WITH SAME ROUTE WITH LOAD.	
12.6	FROM PHATHAN AND DROP OFF		PASSENGE	CK UP AND DROP OFF PASSENGERS, BHUBHUBHU SCHOOL, PICK RS, ZONZA, PICK UP AND DROP OFF ALONG WIOTH OLD T 63 TAXI RANK, BACK WITH SAME ROUTE WITH LOAD.	

		transport Department: Transport Province of KwaZulu-Natal		GAZETTE LGKZNG35-2023-NOV REGION: ALL	
1)	Application Nun	nber: APP0165492	2)	Gazette Number: LGKZNG35-2023-NOV	
3)	Applicant: S NG ID NO. 83052953 Association: NH		4)	Applicant Address: P O BOX 10790 MEERENSEE 3901	
5)	Existing Licence ID NO. NOT APP	e Holder: NOT APPLICABLE 'LICABLE	6)	Existing Licence Holder Address: NOT APPLICABLE	
7)	Type of applicat	ion: NEW OPERATING LICENCE	8)	Operating Licence Number: LGKZN0703000748	
9)	Vehicle Type: M	INIBUS	10)	1 X 15 (SEATED) + 0 (STANDING)	
11)	Region: KING C	ETSHWAYO			
12.1		0052128 - NHLABANE TO MTUBATUBA			
12.2	FROM SOKHULU TAXI RANK INTO ZM 350, TURN RIGHT TO N2 - R102 TO MTUBATUBA TAXI RANK DIRECT AND RETURN. 2209Q92207UV10052129 - NHLABANE TO KWAMBONAMBI FROM SOKHULU TAXI RANK INTO ZM 350, CONTINUE WITH ZM 350 AND CROSS N2 R102 TO KWA-MBONAMBI TAXI RANK, DIRECT AND RETURN.				
12.3	FROM SOKHULL	MEERENSEE, DROP PASSENGERS ONLY, ANGLERS		5, JOIN WITH D1559, TURN RIGHT INTO RBM ROAD, CONTINUE JOHN ROSS PARKWAY R34 TO CBD TAXI RANK, RICHARDSBAY,	
12.4	FROM SOKHULL	0052131 - NHLABANE TO EMPANGENI J TAXI RANK INTO ZM350, LEFT TO P515, RIGHT TO I R34 TO EMPANGENI, A-RANK, DIRECT AND RETUF		IEERENSEE, DROP PASSENGERS ONLY, ANGLERS ROD,	

~	transport		GAZETTE			
2	Department:					
4	Transport Province of KwaZulu-Natal		REGION: ALL			
1)	Application Number: APP0164285	2)	Gazette Number: LGKZNG35-2023-NOV			
1) 3)	Applicant: P THUSI	2) 4)	Applicant Address:			
	ID NO. 5008205555087 Association: ESIKHAWINI TAXI ASSOCIATION		P O BOX 2078 ESIKHAWINI 3887			
5)	Existing Licence Holder: NOT APPLICABLE ID NO. NOT APPLICABLE	6)	Existing Licence Holder Address: NOT APPLICABLE			
7)	Type of application: NEW OPERATING LICENCE	8)	Operating Licence Number: LGKZN0703001278			
9)	Vehicle Type: MINIBUS	10)	1 X 15 (SEATED) + 0 (STANDING)			
11)	Region: KING CETSHWAYO					
12.1	2207YW2207W300050655 - ESIKHAWINI (MPEMBENI) TO RICHARDS B	AY				
	DEPART ESIKHAWINI TAXI RANK, TURN RIGHT INTO MTHOMBONI RC MPEMBENI (LEXON TEA ROOM), TURN BACK ALONG D887, STRAIGH PARKWAY), TURN LEFT INTO WEST CENTRAL ARTERIAL, CARRY STI RICHARDSBAY, ALONG THE SAME ROUTE.	T DOWN THE B1	0 (P106), PAST MADLANKALA, TURN RIGHT INTO R34 (JOHN ROSS			
12.2	2207YW2207W300050647 - ESIKHAWINI TO RICHARDSBAY					
	DEPART ESIKHAWINI TAXI RANK, TURN LEFT INTO MTHOMBONI ROA DOWN THE B10 (P106), PAST MADLANKALA, TURN RIGHT INTO R34 (INTO BULLION BOULEVARD, THEN TURN LEFT INTO TAXI CITY RANK	JOHN ROSS PAI	RKWAY), TURN LEFT WEST CENTRAL ARTERIAL CARRY STRAIGHT			
12.3	2207YW2207XJ00050654 - ESIKHAWINI TO EMPANGENI LOT 63					
	DEPART ESIKHAWINI RANK, TURN LEFT INTO MTHOMBONI ROAD, S PARKWAY), STRAIGHT INTO MAIN ROAD, OFF LOADING AT SPEEDY, TOTAL GARAGE, TURN RIGHT INTO MAXWELL STREET, THEN LEFT I	TURN LEFT INT	O PRESIDENT SWART AVENUE, OFF LOADING AT CENTRAL PARK,			
12.4	2207YW2207W300050648 - ESIKHAWINI TO RICHARDS BAY VIA ALTO	N				
	2. DEPART ESIKHAWINI RANK, LEFT INTO MTHOMBONI ROAD, RIGHT INTO MDLEBE MPUMA (EAST), INTO MELONI (P106), CARRY ON STRAIGHT DOWN THE B10 (P106), PAST MADLANKALA, TURN RIGHT INTO R34 (JOHN ROSS PARKWAY), TURN RIGHT INTO ALUMINA ALLEE, 100 METRES AWAY FROM THE ROAD, OFF LOADING AT BUS STOP (MARINGINI), RETURN. STRAIGHT ACROSS ALUMINA ALLEE, OFF LOADING AT AMALGAMATED, ENGINE GARAGE, IKHWEZI DEPORT BELL, SHELL GARAGE, ZCBF, DOLLAR DRIVE, TURN RIGHT AND LEFT INTO BULLION BOULEVARD AND TURN LEFT INTO TAXI RANK RICHARDSBAY, AND RETURN ALONG THE SAME ROUTE.					
12.5	2207YW2207XJ00050650 - ESIKHAWINI TO EMPANGENI RAIL					
	DEPART ESIKHAWINI RANK, TURN LEFT INTO MTHOMBONI ROAD, C/ R34 (JOHN ROSS PARKWAY), STRAIGHT INTO TANNER ROAD, OFF L RANK, OFF LOADING THEN TURN INTO MAIN ROAD, TURN LEFT AND STREET, THEN LEFT INTO LOT 63 TAXI RANK, TURN RIGHT INTO N2 TO EMPANGNI CIRCLE, LEFT INTO TANNER ROAD, THEN RIGHT INTO MAXWELL STREET, LEFT INTO LOT 63, TAXI RANK EMPANGENI AND	OADING AT KEN RIGHT GRANTH (NGOYA X ROAL D B-RANK, TURN	ITUCKY, POST OFFICE, EMRICMOTORS AND TURN LEFT INTO B IAM HIGHWAY, BACK INTO R34, TURN RIGHT INTO MAXWELL DS) STRAIGHT RIGHT INTO TANNER ROAD, TURN LEFT INTO R34, RIGHT INTO			
12.6	2207YW21004R10050659 - ESIKHAWINI TO DURBAN					
	DEPART ESIKHAWINI RANK, CARRY STRAIGHT INTO D1567, TURN LE ROAD, TURN LEFT INTO UMGENI ROAD, TURN RIGHT INTO LEOPOLD STREET, OFF LOADING AT BEREA NEW MARKET DURBAN, RETURN J	STREET, OFF I	OADING AT DURBAN STATION, CARRY STRAIGHT TO MARKET			
12.7	2207YW2207YW00050661 - 1.PASSENGERS MAY BE PICKED UP AND/ TAXI RANK OR TAXI STOP, WHICH SHALL EXCLUDE BUS STOPS. 2.ENTRY OR RANKING ON PRIVATE PROPERTY IS NOT PERMITTED V WRITTEN PERMISSION OF THE LANDLORD, A COPY OF WHICH MUS SUPPLIED TO THE BOARD.	WITHOUT ST BE	ONLY AT DESIGNATED			
	 WITHOUT HAVING ENTERED INTO AN AGREEMENT WITH OTHER O ON A COMMON ROUTE, AS CONTEMPLATED BY SECTION 88(2)(B) O 22 OF 2000, THE PICKING UP OR SETTING DOWN OF PASSENGERS SUCH ROUTE IS NOT PERMITTED. A COPY OF SUCH AGREEMENT N SUPPLIED TO THE BOARD. AT RANKS, WHETHER ON – STREET OR OFF – STREET, ONLY THE THAT CAN BE ACCOMODATED IN THE DEMARCATED AREA MAY OC RANK, EXCESS VEHICLES MUST HOLD ELSEWHERE AT DESIGNATE HOLDING AREAS. S.RANK PERMITS OR LETTERS OF AUTHORITY MUST BE PRODUCED RESPECT OF ALL RANKS IN MUNICIPAL AREAS, IN PARTICULAR MA 	DF ACT ON MUST BE TAXIS CCUPY THE ED				
	TOWNS AND CITIES AND IN PARTICULAR INTER-PROVINCIAL DESTINATIONS. 6.THE ALLOCATION OF ANY ROUTE OR PORTION OF A ROUTE IS SU TO THE CONDITION THAT IT HAS BEEN APPROVED AND ALLOCATE GOOD FAITH AND THAT SUCH ROUTE WILL BE INVALID SHOULD IT TRANSPIRE THAT THE ROUTE OR PORTION THEREOF WILL, OR HA CAUSED CONFLICT DUE TO IT HAVING BEEN APPROVED BASED OI INCORRECT OR FALSE INFORMATION SUPPLIED TO THE BOARD OI RESULT OF AN ERROR. IN SUCH INSTANCE THE OPERATING LICEN MUST BE RETURNED TO THE BOARD FOR CORRECTION. 7.THE VEHICLE MUST BE COVERED BY MOTOR VEHICLE INSURANCE AS PERSONAL LIABILITY INSURANCE	ED IN NS R AS A NCE				

		transport Department:		GAZETTE LGKZNG35-2023-NOV	
4	Allowing Sur	Transport Province of KwaZulu-Natal		REGION: ALL	
1)	Application Nur	nber: APP0165313	2)	Gazette Number: LGKZNG35-2023-NOV	
3)	ID NO. 70122904	IATHENJWA-ZUNGU 431087 SIKHAWINI TAXI ASSOCIATION	4)	Applicant Address: PO BOX 255 ESIKHAWINI 3887	
5)	Existing Licenc ID NO. NOT APP	e Holder: NOT APPLICABLE PLICABLE	6)	Existing Licence Holder Address: NOT APPLICABLE	
7) 9)	Vehicle Type: M		8) 10)	Operating Licence Number: LGKZN0703001177 1 X 13 (SEATED) + 0 (STANDING)	
11) 12.1	Region: KING C	ETSHWAYO 00050655 - ESIKHAWINI (MPEMBENI) TO RICHAI			
12.1	DEPART ESIKHA MPEMBENI (LEX PARKWAY), TUF	AWINI TAXI RANK, TURN RIGHT INTO MTHOMBO (ON TEA ROOM), TURN BACK ALONG D887, STF	ONI ROAD, CARRY ST RAIGHT DOWN THE B	RAIGHT ACROSS MDLEBE MPUMA ROBOTS ALONG D887 TO 10 (P106), PAST MADLANKALA, TURN RIGHT INTO R34 (JOHN ROSS LION BOULEVARD, THEN LEFT INTO TAXI CITY RANK	
12.2	DEPART ESIKHA DOWN THE B10		R34 (JOHN ROSS PA	MDLEBE MPUMA (EAST), INTO MELONI (P106). CARRY STRAIGHT RKWAY), TURN LEFT WEST CENTRAL ARTERIAL CARRY STRAIGHT OPTINEN LONG THE SAME POLITE	
12.3		0050654 - ESIKHAWINI TO EMPANGENI LOT 63	RANK RICHARDSBAT	, RETORN ALONG THE SAME ROOTE.	
	PARKWAY), STR	RAIGHT INTO MAIN ROAD, OFF LOADING AT SPE	EEDY, TURN LEFT INT	01567, TURN RIGHT INTO N2, LEFT INTO R34 (JOHN ROSS O PRESIDENT SWART AVENUE, OFF LOADING AT CENTRAL PARK, XI RANK EMPANGENI AND RETURN ALONG THE SAME ROUTE.	
12.4		00050648 - ESIKHAWINI TO RICHARDS BAY VIA			
	2. DEPART ESIKHAWINI RANK, LEFT INTO MTHOMBONI ROAD, RIGHT INTO MDLEBE MPUMA (EAST), INTO MELONI (P106), CARRY ON STRAIGHT DOWN THE B10 (P106), PAST MADLANKALA, TURN RIGHT INTO R34 (JOHN ROSS PARKWAY), TURN RIGHT INTO ALUMINA ALLEE, 100 METRES AWAY FROM THE ROAD, OFF LOADING AT BUS STOP (MARINGINI), RETURN. STRAIGHT ACROSS ALUMINA ALLEE, OFF LOADING AT AMALGAMATED, ENGINE GARAGE, IKHWEZI DEPORT BELL, SHELL GARAGE, ZCBF, DOLLAR DRIVE, TURN RIGHT AND LEFT INTO BULLION BOULEVARD AND TURN LEFT INTO TAXI RANK RICHARDSBAY, AND RETURN ALONG THE SAME ROUTE.				
12.5	2207YW2207XJ0	0050650 - ESIKHAWINI TO EMPANGENI RAIL			
	R34 (JOHN ROS RANK, OFF LOA STREET, THEN TO EMPANGNI (S PARKWAY), STRAIGHT INTO TANNER ROAD, DING THEN TURN INTO MAIN ROAD, TURN LEF LEFT INTO LOT 63 TAXI RANK, TURN RIGHT INT	OFF LOADING AT KEN T AND RIGHT GRANT O N2 (NGOYA X ROAI T INTO B-RANK, TURN	RIGHT INTO TANNER ROAD, TURN LEFT INTO R34, RIGHT INTO	
12.6	2207YW2207XJ0	0050657 - ESIKHAWINI (PORT DUNFORD) TO EI	MPANGENI		
	STRAIGHT TO M MADLANKAL, TU MOTORS, LEFT	IASONGO X ROADS, TURN LEFT INTO MDLEBE JRN LEFT INTO R34 (JOHN ROSS PARKWAY), TI	MPUMA, RIGHT INTO URN LEFT INTO TANN ND RIGHT INTO GRAN	OM AND TURN BACK ALONG D537, TURN LEFT INTO D1597, MELONI (P106), CARRY STRAIGHT DOWNTHE B10 (P106), PAST ER ROAD, OFFLOADING AT KENTUCKY, POST OFFICE, EMRIC TAM HIGHWAY, TURN RIGHT INTO MAXWELL STREET, THEN LEFT	
12.7	TAXI RANK OR 2.ENTRY OR RA WRITTEN PERI SUPPLIED TO	00050661 - 1.PASSENGERS MAY BE PICKED UP TAXI STOP, WHICH SHALL EXCLUDE BUS STOI NKING ON PRIVATE PROPERTY IS NOT PERMIT VISSION OF THE LANDLORD, A COPY OF WHIC THE BOARD. ING ENTERED INTO AN AGREEMENT WITH OTI	PS. ITED WITHOUT H MUST BE	ONLY AT DESIGNATED	
	ON A COMMON 22 OF 2000, TH SUCH ROUTE I SUPPLIED TO 4.AT RANKS, WI THAT CAN BE	I ROUTE, AS CONTEMPLATED BY SECTION 88(E PICKING UP OR SETTING DOWN OF PASSEN S NOT PERMITTED. A COPY OF SUCH AGREEM THE BOARD. HETHER ON – STREET OR OFF – STREET, ONLY ACCOMODATED IN THE DEMARCATED ARA M S VEHICLES MUST HOLD ELSEWHERE AT DESIG	2)(B) OF ACT GERS ON IENT MUST BE Y THE TAXIS AY OCCUPY THE		
	5.RANK PERMIT RESPECT OF A TOWNS AND C DESTINATIONS 6.THE ALLOCAT	S OR LETTERS OF AUTHORITY MUST BE PROD ALL RANKS IN MUNICIPAL AREAS, IN PARTICULA ITIES AND IN PARTICULAR INTER-PROVINCIAL	AR MAJOR IS SUBJECT		
	GOOD FAITH A TRANSPIRE TH CAUSED CONF INCORRECT O	ND THAT SUCH ROUTE WILL BE INVALID SHOU HAT THE ROUTE OR PORTION THEREOF WILL, ('LICT DUE TO IT HAVING BEEN APPROVED BAS R FALSE INFORMATION SUPPLIED TO THE BOA	ILD IT OR HAS SED ON ARD OR AS A		
	MUST BE RETU 7.THE VEHICLE	I ERROR. IN SUCH INSTANCE THE OPERATING JRNED TO THE BOARD FOR CORRECTION. MUST BE COVERED BY MOTOR VEHICLE INSUI LIABILITY INSURANCE			

	transport Department: Transport Province of KwaZulu-Natal		GAZETTE LGKZNG35-2023-NOV REGION: ALL		
1)	Application Number: APP0166240	2)	Gazette Number: LGKZNG35-2023-NOV		
3)	Applicant: GZ SHANDU ID NO. 5901095486084 Association: ESIKHAWINI TAXI ASSOCIATION	4)	Applicant Address: P O BOX 126 ESIKHAWINI 3887		
5)	Existing Licence Holder: NOT APPLICABLE ID NO. NOT APPLICABLE	6)	Existing Licence Holder Address: NOT APPLICABLE		
7)	Type of application: NEW OPERATING LICENCE	8)	Operating Licence Number: LGKZN0703000107		
9)	Vehicle Type: MINIBUS	10)	1 X 15 (SEATED) + 0 (STANDING)		
11)	Region: KING CETSHWAYO				
12.1	2207YW2207W300050655 - ESIKHAWINI (MPEMBENI) TO RICHARDS	BAY			
12.2	DEPART ESIKHAWINI TAXI RANK, TURN RIGHT INTO MTHOMBONI ROAD, CARRY STRAIGHT ACROSS MDLEBE MPUMA ROBOTS ALONG D887 TO MPEMBENI (LEXON TEA ROOM), TURN BACK ALONG D887, STRAIGHT DOWN THE B10 (P106), PAST MADLANKALA, TURN RIGHT INTO R34 (JOHN ROSS PARKWAY), TURN LEFT INTO WEST CENTRAL ARTERIAL, CARRY STRAIGHT TO BULLION BOULEVARD, THEN LEFT INTO TAXI CITY RANK RICHARDSBAY, ALONG THE SAME ROUTE. 2207YW2207W300050647 - ESIKHAWINI TO RICHARDSBAY				
	DEPART ESIKHAWINI TAXI RANK, TURN LEFT INTO MTHOMBONI R DOWN THE B10 (P106), PAST MADLANKALA, TURN RIGHT INTO R34 INTO BULLION BOULEVARD, THEN TURN LEFT INTO TAXI CITY RAI	4 (JOHN ROSS PAR	RKWAY), TURN LEFT WEST CENTRAL ARTERIAL CARRY STRAIGHT		
12.3	2207YW2207XJ00050654 - ESIKHAWINI TO EMPANGENI LOT 63				
	DEPART ESIKHAWINI RANK, TURN LEFT INTO MTHOMBONI ROAD, PARKWAY), STRAIGHT INTO MAIN ROAD, OFF LOADING AT SPEED TOTAL GARAGE, TURN RIGHT INTO MAXWELL STREET, THEN LEF	Y, TURN LEFT INT	O PRESIDENT SWART AVENUE, OFF LOADING AT CENTRAL PARK,		
12.4	2207YW2207W300050648 - ESIKHAWINI TO RICHARDS BAY VIA ALT	ON			
	2. DEPART ESIKHAWINI RANK, LEFT INTO MTHOMBONI ROAD, RIGHT INTO MDLEBE MPUMA (EAST), INTO MELONI (P106), CARRY ON STRAIGHT DOWN THE B10 (P106), PAST MADLANKALA, TURN RIGHT INTO R34 (JOHN ROSS PARKWAY), TURN RIGHT INTO ALUMINA ALLEE, 100 METRES AWAY FROM THE ROAD, OFF LOADING AT BUS STOP (MARINGINI), RETURN. STRAIGHT ACROSS ALUMINA ALLEE, OFF LOADING AT AMALGAMATED, ENGINE GARAGE, IKHWEZI DEPORT BELL, SHELL GARAGE, ZCBF, DOLLAR DRIVE, TURN RIGHT AND LEFT INTO BULLION BOULEVARD AND TURN LEFT INTO TAXI RANK RICHARDSBAY, AND RETURN ALONG THE SAME ROUTE.				
12.5	2207YW2207XJ00050650 - ESIKHAWINI TO EMPANGENI RAIL				
	DEPART ESIKHAWINI RANK, TURN LEFT INTO MTHOMBONI ROAD, CARRY STRAIGHT INTO D1567, TURN RIGHT INTO N2 (FREEWAY), TURN LEFT INTO R34 (JOHN ROSS PARKWAY), STRAIGHT INTO TANNER ROAD, OFF LOADING AT KENTUCKY, POST OFFICE, EMRICMOTORS AND TURN LEFT INTO B RANK, OFF LOADING THEN TURN INTO MAIN ROAD, TURN LEFT AND RIGHT GRANTHAM HIGHWAY, BACK INTO R34, TURN RIGHT INTO MAXWELL STREET, THEN LEFT INTO LOT 63 TAXI RANK, TURN RIGHT INTO N2 (NGOYA X ROADS) STRAIGHT TO EMPANGNI CIRCLE, LEFT INTO LOT 63, TAXI RANK EMPANGENI AND RETURN ALONG THE SAME ROUTE.				
12.6	2207YW2207XJ00050657 - ESIKHAWINI (PORT DUNFORD) TO EMPA	NGENI			
	DEPART ESIKHAWINI RANK TO PORT DUNFORD, ALONG D537 TO STRAIGHT TO MASONGO X ROADS, TURN LEFT INTO MDLEBE MPI MADLANKAL, TURN LEFT INTO R34 (JOHN ROSS PARKWAY), TURN MOTORS, LEFT INTO B-RANK, BACK INTO MAIN ROAD, LEFT AND F INTO LOT 63 TAXI RANK EMPANGNI, AND RETURN ALONG THE SAU	JMA, RIGHT INTO I LEFT INTO TANN RIGHT INTO GRAN	MELONI (P106), CARRY STRAIGHT DOWNTHE B10 (P106), PAST ER ROAD, OFFLOADING AT KENTUCKY, POST OFFICE, EMRIC		

		transport Department: Transport Province of KwaZulu-Natal		GAZETTE LGKZNG35-2023-NOV REGION: ALL
1)	Application Nur	nber: APP0166367	2)	Gazette Number: LGKZNG35-2023-NOV
3)	Applicant: MN E ID NO. 71070407 Association: VF		4)	Applicant Address: PO BOX 675 VRYHEID
5)	Existing Licence ID NO. NOT APP	e Holder: NOT APPLICABLE PLICABLE	6)	3100 Existing Licence Holder Address: NOT APPLICABLE
7) 9)	Type of applicat Vehicle Type: M	tion: NEW OPERATING LICENCE	8) 10)	Operating Licence Number: LGKZN0803001159 1 X 12 (SEATED) + 0 (STANDING)
11)	Region: ZULUL/	AND		
12.1	2100M11000FT1	0047692 - VRYHEID TO WANDERERS & WOLMARA	NS (WANDERERS 8	WOLMARANS)
	STREET, LEFT II PASSING GREY STREET, INTO D	NTO JOUBERT STREET, THEN RIGHT AGAIN INTO LINGSTAD THEN RIGHT TO R51 PASSING BALFOU DE VILLIERS, INTO WANDERERS STREET,TAXI RAM	PIENAAR STREET, R TO JOIN N3 PASS IK IN JOHANNESBU	REET, INTO R34 AND TURN RIGHT INTO N11 INTO LAINGSNEK IN VOLKRUST, THEN CONTINUE WITH R23 PAST STANDERTON, SING HEIDELBERG TURN LEFT TO M2 WEST,TURN INTO RISSIK IRG, AND RETURN USING THE SAME ROUTE
12.2	FROM VRYHEID	1047693 - VRYHEID PLAZA TAXI RANK TO NONGON PLAZA TAXI RANK INTO STRETCH CRESCENT RO DME POLICE STATION THEN TURN RIGHT INTO RE	AD, TURN LEFT IN	TO R66, CONTINUE WITH THE SAME ROAD, TURN RIGHT INTO G R66 INTO NONGOMA TAXI RANK AND RETURN USING THE SAME
12.3	2100M12206YW	10047695 - VRYHEID PLAZA TAXI RANK TO MAHLA		ME ROAD TURN LEFT INTO R66 AND CONTINUE WITH R66, THEN
		TO MAHLABATHINI THEN PROCEED TO MASHONA		
12.4	2100M121005B1	0047696 - VRYHEID PLAZA TAXI RANK TO EMPANO	GENI	
	ROAD, PASS ME			FT INTO EAST STREET INTO R34 AND CONTINUE WITH THE SAME TURN RIGHT INTO EMPANGENI TAXI RANK AND RETURN.
12.5	2100M12206LS1	0047697 - VRYHEID PLAZA TAXI RANK TO DURBAN	1	
	FROM VRYHEID PLAZA TAXI RANK LEFT INTO EAST STREET INTO R34 AND CONTINUE ALONG R34, PASS MELMOTH JOINING R66, PASS ESHOWE, PASS GINGINDLOVU TILL JOIN N2 PROCEED ALONG N2, PASS BALLITO THEN CONTINUE ALONG THE COAST THEN TURN LEFT INTO UMGENI ROAD AND TURN RIGHT INTO LEOPARD STREET THEN JOIN BEREA ROAD, CONTINUE INTO NEW MARKET TURN INTO OLD FORT ROAD THEN TURN LEFT INTO UMGENI ROAD AGAIN INTO NEW DURBAN STATION TAXI RANK AND RETURN. RETURN JOURNEY: SAME AS FORWARD JOURNEY			
12.6	2100M12100HB1	0047698 - VRYHEID PLAZA TO PONGOLA		
		PLAZA TAXI RANK INTO STRETCH CRESCENT, TU I LEFT INTO N2 AND PROCEED UNTIL REACHING F		, CONTINUE ALONG R69, PASS LOUWSBURG, CONTINUE ALONG IK, AND RETURN.
		IEY: SAME AS FORWARD.		
12.7	FROM VRYHEID	2047699 - VRYHEID PLAZA TO PAULPIETTERSBUR PLAZA TAXI RANK INTO STRETCH CRESCENT RC IT INTO PAULPIETTERSBURG TAXI RANK.		TO R69, TURN LEFT INTO P34/4, CONTINUE WITH THE SAME ROAD
	TURN RIGHT IN	PLAZA TAXI RANK, INTO CHURCH STREET, TURN TO PAULPIETTERSBURG TAXI RANK AND RETURI PSY: SAME AS FORWARD JOURNEY.		T STREET, JOIN R33, CONTINUE WITH THE SAME ROAD AND
12.8		0047700 - VRYHEID PLAZA TAXI RANK TO DUNDE	E.	
		PLAZA TAXI RANK, TURN RIGHT INTO CHURCH S RN RIGHT INTO DUNDEE TAXI RANK AND RETURN		ALONG CHURCH STREET, JOIN R34 BECOMING R33, INTO AND
		IEY: SAME AS FORWARD JOURNEY.		
12.9	FROM VRYHEID	0047694 - VRYHEID PLAZA TAXI RANK TO NEWCA: TAXI RANK INTO CHURCH STREET,INTO R33 TUR IING ALLEN STREET, PROCEED INTO NEWCASTLE	N RIGHT AT BLOOD	D RIVER, PASS UTRCHT, THEN TURN LEFT INTO R23 THEN TURN IETURN.
	RETURN JOURN	IEY: SAME AS FORWARD JOURNEY.		
12.10	1. PASSENGERS	UND TRIP DURBAN, NO PASSENGERS MAY BE PIC	AT DESIGNATED TA CKED UP EN ROUTE	XI RANK OR TAXI STOP, WHICH SHALL EXCLUDE BUS STOPS. FROM LEAVING VRYHEID, UNTIL REACHING THE DURBAN
	3.ON THE RETU 4.ENTRY OR RA SUPPLIED TO T	RN TRIP TO VRYHEID, NO PASSENGERS MAY BE S NKING ON PRIVATE PROPERTY IS NOT PERMITTE HE BOARD.	D WITHOUT WRITT	EN PERMISSION OF THE LANDLORD, A COPY OF WHICH MUST BE
	ACT 22 OF 2000 BE SUPPLIED TO	, THE PICKING UP OR SETTING DOWN OF PASSEN O THE BOARD.	IGERS ON SUCH R	COMMON ROUTE, AS CONTEMPLATED BY SECTION 88 (2)(B) OF DUTE IS NOT PERMITTED. A COPY OF SUCH AGREEMENT MUST
	7.PICKING UP O	'S ARE REQUIRED FOR ALL RANKS, IN PARTICULA R SETTING DOWN OF PASSENGERS ONLY PERMI RVICE TO BE ALLOCATED ONLY TO INDEFINITE O	TTED AT RANKS AN	



transport Department: Transport Province of KwaZulu-Natal

GAZETTE LGKZNG35-2023-NOV REGION: ALL

		transport Department: Transport Province of KwaZulu-Natal		GAZETTE LGKZNG35-2023-NOV REGION: ALL
1)	Application Nun	nber: APP0166420	2)	Gazette Number: LGKZNG35-2023-NOV
3)	Applicant: BP S ID NO. 87122609 Association: HL		4)	Applicant Address: P.O BOX 63 EMONDLO 3105
5)	Existing Licence ID NO. NOT APF	9 Holder: NOT APPLICABLE 2LICABLE	6)	Existing Licence Holder Address: NOT APPLICABLE
7)	Type of applicat	ion: NEW OPERATING LICENCE	8)	Operating Licence Number: NOTAVAILABLE
9)	Vehicle Type: M	INIBUS	10)	1 X 15 (SEATED) + 0 (STANDING)
11)	Region: ZULULA	AND		
12.2	TAKE R34, PASS STANDERTON, T N3 AND PROCES 2207XJ2202BQ10 FROM MVUNYAI R34, AND PASS	S UTRECHT, UNTIL YOU REACH N11, TURN RIGHT TI I'URN RIGHT USING P4/4 TO N3 TO HEIDELBERG, TL ED TO JOHANNESBURG TAXI RANK, OFF LOAD AND 2054640 - MVUNYANE TO NEWCASTLE NE TAXI RANK, JOIN P199, TURN LEFT INTO P258 TC	D VOLKSRUST, L JRN TO VOSLOO PICK UP AND RI MEET P54, AT 1 OAD, TURN LEFT	HE INTERSECTION OF NOUTU TO BLOOD RIVER, PROCEED ALONG INTO N11 TURN LEFT SHORTLY AND TURN RIGHT INTO R84 INTO
12.3				
12.4	FROM MVUNYAI PASS GRACE IN			258, TURN RIGHT MONDLO, AND PROCEED AND PASS NKANDE EE TAXI RANK AND PROCEED TO, TURN TO THE RANK, OFF LOAD
12.5	FROM MVUNYA	0054642 - MVUNYANE TO NQUTU NE TAXI RANK JOIN P199, AT THE INTERSECTION, T PICK UP PASSENGERS AND RETURN ALONG THE S) P258 INTO R9, TURN LEFT AND PROCEED TO NQUTU TAXI RANK,
12.6	FROM MVUHYAI REACH EMONDI		NSIMBI ROAD, T	ET P258 WHICH IS MONDLO, NOUTU ROAD, TURN RIGHT UNTIL YOU URN LEFT R14 TO VRYHEID INTO VRYHEID ROAD, INTO R34, TURN UP AND RETURN,

	transport Department: Transport Province of KwaZulu-Natal		GAZETTE LGKZNG35-2023-NOV REGION: ALL
1)	Application Number: APP0166421	2)	Gazette Number: LGKZNG35-2023-NOV
3)	Applicant: MP NGEMA ID NO. 7912126186088 Association: HLAHLINDLELA TAXI ASSOCIATION	4)	Applicant Address: P O BOX 2570 EMONDLO VRYHEID
5)	Existing Licence Holder: NOT APPLICABLE ID NO. NOT APPLICABLE	6)	3105 Existing Licence Holder Address: NOT APPLICABLE
7)	Type of application: NEW OPERATING LICENCE	8)	Operating Licence Number: NOTAVAILABLE
9)	Vehicle Type: MINIBUS	10)	1 X 15 (SEATED) + 0 (STANDING)
11)	Region: ZULULAND		
, 12.1	2207W31205GJ10054643 - MVUNYANE TO JOHANNESBURG		
	FROM MVUNYANE TAXI RANK, JOIN P199 TO P258, TURN LEFT PI TAKE R34, PASS UTRECHT, UNTIL YOU REACH N11, TURN RIGHT STANDERTON, TURN RIGHT USING P4/4 TO N3 TO HEIDELBERG, N3 AND PROCEED TO JOHANNESBURG TAXI RANK, OFF LOAD AI	TO VOLKSRUST, U TURN TO VOSLOOF	RUS TAXI RANK, OFF LOAD PASSENGERS AND PROCEED ALONG
12.2	2207XJ2202BQ10054640 - MVUNYANE TO NEWCASTLE		
	FROM MVUNYANE TAXI RANK, JOIN P199, TURN LEFT INTO P258 R34, AND PASS UTRECHT, TURN LEFT INTO R37, INTO OSIZWENI ALLEN STREET, PROCEED TO NEWCASTLE TAXI RANK AND RETI	ROAD, TURN LEFT	HE INTERSECTION OF NQUTU TO BLOOD RIVER, PROCEED ALONG INTO N11 TURN LEFT SHORTLY AND TURN RIGHT INTO R84 INTO ME ROUTE.
12.3	2207XJ2206LS10054644 - MVUNYANE TO DURBAN		
		, PASS MELMOTH IN FF RAMP BALLITO, I	ITO R32 AND PASS ESHOWE INTO R20, PASS GINGINDLOVU INTO NTO UMGENI ROAD, PASS DURBAN STATION INTO SOLDIERS WAY,
12.4	2207XJ2207BP10054641 - MVUNYANE TO DUNDEE		
	FROM MVUNYANE TAXI RANK, JOIN P199 AT THE INTERSECTION PASS GRACE INTO P54, TURN RIGHT TO BLOODRIVER, INTO R33 AND PICK UP AND RETURN ALONG THE SAME ROUTE		258, TURN RIGHT MONDLO, AND PROCEED AND PASS NKANDE EE TAXI RANK AND PROCEED TO, TURN TO THE RANK, OFF LOAD
12.5	2207XJ2207GY10054642 - MVUNYANE TO NQUTU		
	FROM MVUNYANE TAXI RANK JOIN P199, AT THE INTERSECTION OFF LOAD AND PICK UP PASSENGERS AND RETURN ALONG THE		P258 INTO R9, TURN LEFT AND PROCEED TO NQUTU TAXI RANK,
12.6	2207XJ2207J510054638 - MVUNYANE TO VRYHEID		
		DBINSIMBI ROAD, TU	T P258 WHICH IS MONDLO, NQUTU ROAD, TURN RIGHT UNTIL YOU JRN LEFT R14 TO VRYHEID INTO VRYHEID ROAD, INTO R34, TURN UP AND RETURN,

		transport Department: Transport Province of KwaZulu-Natal		GAZETTE LGKZNG35-2023-NOV REGION: ALL	
1)	Application Nun	nber: APP0166423	2)	Gazette Number: LGKZNG35-2023-NOV	
3)	Applicant: DM B ID NO. 74060859 Association: HL		4)	Applicant Address: P.O BOX 2570 NQUTHU 3135	
5)	Existing Licence ID NO. NOT APF	B Holder: NOT APPLICABLE PLICABLE	6)	Existing Licence Holder Address: NOT APPLICABLE	
7)	Type of applicat	ion: NEW OPERATING LICENCE	8)	Operating Licence Number: NOTAVAILABLE	
9)	Vehicle Type: M	INIBUS	10)	1 X 15 (SEATED) + 0 (STANDING)	
11)	Region: ZULULA	AND			
12.2	FROM MVUNYANE TAXI RANK, JOIN P199 TO P258, TURN LEFT PROCEED AND JOIN NOUTU, BLOODRIVER ROAD, TURN RIGHT AND PASS BLOODRIVER TAKE R34, PASS UTRECHT, UNTIL YOU REACH N11, TURN RIGHT TO VOLKSRUST, USING R23, CONTINUE ON P4/6, THAT BECOMES P4/5, CONTINUE STANDERTON, TURN RIGHT USING P4/4 TO N3 TO HEIDELBERG, TURN TO VOSLOORUS TAXI RANK, OFF LOAD PASSENGERS AND PROCEED ALONG N3 AND PROCEED TO JOHANNESBURG TAXI RANK, OFF LOAD AND PICK UP AND RETURN ALONG THE SAME ROUTE. 2207XJ2202BQ10054640 - MVUNYANE TO NEWCASTLE FROM MVUNYANE TAXI RANK, JOIN P199, TURN LEFT INTO P258 TO MEET P54, AT THE INTERSECTION OF NOUTU TO BLOOD RIVER, PROCEED ALONG R34, AND PASS UTRECHT, TURN LEFT INTO R37, INTO OSIZWENI ROAD, TURN LEFT INTO N11 TURN LEFT SHORTLY AND TURN RIGHT INTO R84 INTO ALLEN STREET. PROCEED TO NEWCASTLE TAXI RANK AND RETURN ALONG THE SAME ROUTE.				
12.3	2207XJ2206LS10054644 - MVUNYANE TO DURBAN FROM MNUVYANE TAXI RANK, JOIN P199 AT THE STOP SIGN, TURN RIGHT USING P258 AND PASS MONDLO, TURN RIGHT INTO R14 AND PASS VRYHEID INTO R34 AND PASS MELMOTH, TURN RIGHT INTO R34, PASS MELMOTH INTO R32 AND PASS ESHOWE INTO R20, PASS GINGINDLOVU INTO R23 INTO STANGER AND PASS INTO R15 INTO FREEWAY R28, OFF RAMP BALLITO, INTO UMGENI ROAD, PASS DURBAN STATION INTO SOLDIERS WAY, PROCEED TO BEREA MARKET AND INTO UNIVERSITY PARK TAXI RANK AND RETURN ALONG THE SAME ROUTE.				
12.4	FROM MVUNYAI PASS GRACE IN			258, TURN RIGHT MONDLO, AND PROCEED AND PASS NKANDE EE TAXI RANK AND PROCEED TO, TURN TO THE RANK, OFF LOAD	
12.5	FROM MVUNYA	0054642 - MVUNYANE TO NQUTU NE TAXI RANK JOIN P199, AT THE INTERSECTION, T PICK UP PASSENGERS AND RETURN ALONG THE S		P258 INTO R9, TURN LEFT AND PROCEED TO NQUTU TAXI RANK,	
12.6	FROM MVUHYAI REACH EMONDI		INSIMBI ROAD, TI	ET P258 WHICH IS MONDLO, NQUTU ROAD, TURN RIGHT UNTIL YOU JRN LEFT R14 TO VRYHEID INTO VRYHEID ROAD, INTO R34, TURN UP AND RETURN,	

×		transnort		
2		transport		GAZETTE
5		Department:		LGKZNG35-2023-NOV
4	Allower and	Transport Province of KwaZulu-Natal		REGION: ALL
1)	Application Nu	mber: APP0164367	2)	Gazette Number: LGKZNG35-2023-NOV
3)	Applicant: SD Z ID NO. 8103275 Association: M.		4)	Applicant Address: PO BOX 16 MAHLABATHINI 3865
5)	Existing Licence ID NO. 4406030	e Holder: E ZULU 151083	6)	Existing Licence Holder Address: P O BOX 16 MAHLABATHINI
				3865
7)		tion: DECEASED TRANSFER	8)	Operating Licence Number: LGKZN0803000303
9)	Vehicle Type: N		10)	1 X 13 (SEATED) + 0 (STANDING)
11) 12.1	Region: ZULUL			
	FROM ULUNDI I STRAIGHT INTO TURN RIGHT IN ARGYLE STREE) N3. PROCEED ALONG N3 UNTIL DURBAN, TURN LEFT IN TO OSBORNE TAXI RANK (DURBAN STATION) OFF-LOAD /	TO ALICE S AND LOAD GE INTO N2	ROCEED LEFT ALONG R66 UNTIL JOINING DOKODWENI RAM PLAZA STREET AND OFF-LOAD, TURN RIGHT UMNGENI ROAD (R102) AND , PROCEED WITH STAMFORT HILL ROAD AND TURN RIGHT INTO 2 NORTH OR PROCEED WITH M4 NORTH AND JOIN N2 NORTH AT TE.
12.2	2206YH2207XJ1	0051905 - ULUNDI TO EMPANGENI		
	BIYELA STREET	PLAZA TAXI RANK JOIN PRINCESS MAGOGO ROAD AND P I TO OK TAXI RANK, OFFLOADING AND LOADING , REJOIN NK USING THE SAME ROUTE.	ROCEED T I R34 TO M	'O KIND DINIZULU HIGHWAY (R66) AND JOIN R34 AND TURN INTO AXWELL OLD TAXI RANK LOAD AND OFF-LOAD. RETURN TO ULUNDI
12.3	2206YH2206Y41	0051906 - ULUNDI TO MELMOTH		
	FROM ULUNDI I MELMOTH, TUR	PLAZA TAXI RANK JOIN PRINCESS MAGOGO ROAD AND P N LEFT INTO VICTORIA STREET INTO MELMOTH TAXI RAI	ROCEED 1 NK. RETUR	TO KIND DINIZULU HIGHWAY (R66) AND JOIN R34, TURN LEFT TO RN TO ULUNDI PLAZA TAXI RANK USING THE SAME ROUTE.
12.4	2206YH2207J51	0051907 - ULUNDI TO VRYHEID		
	PROCEED ALO	NG THE ROAD INTO VRYHEID AND JOIN CHURCH STREET	INTO VRY	TO KIND DINIZULU HIGHWAY (R66). TURN LEFT INTO R34 AND HEID PLAZA TAXI RANK, OFF-LOAD AND LOAD. PROCEED TO TURN TO ULUNDI PLAZA TAXI RANK USING THE SAME ROUTE.
12.5	2206YH22076I10	0051908 - ULUNDI TO NONGOMA		
		PLAZA TAXI RANK JOIN PRINCESS MAGOGO ROAD AND P OFF-LOAD AND LOAD. RETURN TO ULUNDI PLAZA TAXI F		O KIND DINIZULU HIGHWAY, TURN RIGHT INTO R66 AND PROCEED G THE SAME ROUTE.
12.6	2206YH2209QU	10051910 - ULUNDI TO MANDINI		
				ROCEED UNTIL JOINING R102 AND TURN RIGHT PASSING ZA TAXI RANK. RETURN TO ULUNDI PLAZA TAXI RANK USING THE
12.7	2206YH11008Z1	0051912 - ULUNDI TO JOHANNESBURG		
	PASSING VOLK EAST TURNING	RUST AND JOIN N3 NORTH AND TURN LEFT INTO VOSLO	ORUS TAX	OUTH, PROCEED AND JOIN R34 NORTH, JOIN N11 NORTH TO R23 I RANK, OFFLOAD AND REJOIN N3 NORTH. JOIN M1 NORTH INTO M2 S STREET AND TURN LEFT INTO WANDERERS STREET, PARK CITY HE SAME ROUTE.
12.8	2206YH2207EP	10051913 - ULUNDI TO NKANDLA		
	PROCEED TO N	IKANDLA TAXI RANK, OFF-LOAD AND LOAD. RETURN TO	OIN R66 SO ULUNDI PL	OUTH AND JOIN R68 NORTH. TURN LEFT INTO NKANDLA ROAD AND AZA TAXI RANK USING THE SAME ROUTE.
12.9	2206YH2206YH	00051915 - ULUNDI TO NQUTHU VIA BABANANGO		
				DUTH AND JOIN R68 TO BABANANGO, OFF-LOAD AT BABANANGO RETURN BACK TO ULUNDI PLAZA TAXI RANK USING THE SAME

		transport Department: Transport		GAZETTE LGKZNG35-2023-NOV	
	Aller Still	Province of KwaZulu-Natal		REGION: ALL	
1) 3)	Application Nur Applicant: SD Z	nber: APP0164368	2) 4)	Gazette Number: LGKZNG35-2023-NOV Applicant Address:	
5,	ID NO. 81032757		-,	PO BOX 16 MAHLABATHINI 3865	
5)	Existing Licence ID NO. 44060307	a Holder: E ZULU I51083	6)	Existing Licence Holder Address: P O BOX 16 MAHLABATHINI	
7)	Type of applicat	ion: DECEASED TRANSFER	8)	3865 Operating Licence Number: LGKZN0803000126	
9)	Vehicle Type: M	INIBUS	10)	1 X 13 (SEATED) + 0 (STANDING)	
11)	Region: ZULULA	AND			
12.1	FROM ULUNDI F STRAIGHT INTO TURN RIGHT IN ARGYLE STREE	N3. PROCEED ALONG N3 UNTIL DURBAN, TURN LEFT TO OSBORNE TAXI RANK (DURBAN STATION) OFF-LO	T INTO ALICE S AD AND LOAD, RIDGE INTO N2	COCEED LEFT ALONG R66 UNTIL JOINING DOKODWENI RAM PLAZA TREET AND OFF-LOAD, TURN RIGHT UMNGENI ROAD (R102) AND PROCEED WITH STAMFORT HILL ROAD AND TURN RIGHT INTO NORTH OR PROCEED WITH M4 NORTH AND JOIN N2 NORTH AT E.	
12.2	2206YH2207XJ1	0051905 - ULUNDI TO EMPANGENI			
	BIYELA STREET	TO OK TAXI RANK JOIN PRINCESS MAGOGO ROAD AN TO OK TAXI RANK, OFFLOADING AND LOADING , REJ IK USING THE SAME ROUTE.	IOIN R34 TO MA	XWELL OLD TAXI RANK LOAD AND OFF-LOAD. RETURN TO ULUNDI	
12.3		0051906 - ULUNDI TO MELMOTH) KIND DINIZULU HIGHWAY (R66) AND JOIN R34, TURN LEFT TO	
	MELMOTH, TUR	N LEFT INTO VICTORIA STREET INTO MELMOTH TAXI		N TO ULUNDI PLAZA TAXI RANK USING THE SAME ROUTE.	
12.4	2206YH2207J510051907 - ULUNDI TO VRYHEID FROM ULUNDI PLAZA TAXI RANK JOIN PRINCESS MAGOGO ROAD AND PROCEED TO KIND DINIZULU HIGHWAY (R66). TURN LEFT INTO R34 AND PROCEED ALONG THE ROAD INTO VRYHEID AND JOIN CHURCH STREET INTO VRYHEID PLAZA TAXI RANK, OFF-LOAD AND LOAD. PROCEED TO STRETCH CRESCENT STREET DIRECT TO THE RAILWAY STATION TAXI RANK. RETURN TO ULUNDI PLAZA TAXI RANK USING THE SAME ROUTE.				
12.5	FROM ULUNDI F			NIND DINIZULU HIGHWAY, TURN RIGHT INTO R66 AND PROCEED	
12.6		OFF-LOAD AND LOAD. RETURN TO ULUNDI PLAZA TA 0051910 - ULUNDI TO MANDINI	XI RANK USING	S THE SAME ROUTE.	
	FROM ULUNDI F	LAZA TAXI RANK JOIN PRINCESS MAGOGO ROAD AN		OCEED UNTIL JOINING R102 AND TURN RIGHT PASSING A TAXI RANK. RETURN TO ULUNDI PLAZA TAXI RANK USING THE	
12.7	FROM ULUNDI F PASSING VOLKF EAST TURNING	RUST AND JOIN N3 NORTH AND TURN LEFT INTO VOS	LOORUS TAXI	UTH, PROCEED AND JOIN R34 NORTH, JOIN N11 NORTH TO R23 RANK, OFFLOAD AND REJOIN N3 NORTH. JOIN M1 NORTH INTO M2 S STREET AND TURN LEFT INTO WANDERERS STREET, PARK CITY IE SAME ROUTE.	
12.8	FROM ULUNDI F	0051913 - ULUNDI TO NKANDLA 'LAZA TAXI RANK JOIN PRINCESS MAGOGO ROAD AN KANDLA TAXI RANK. OFF-LOAD AND LOAD. RETURN '		UTH AND JOIN R68 NORTH. TURN LEFT INTO NKANDLA ROAD AND ZA TAXI RANK USING THE SAME ROUTE.	
12.9	2206YH2206YH0 FROM ULUNDI F TAXI RANK. PRO	0051915 - ULUNDI TO NQUTHU VIA BABANANGO ILAZA TAXI RANK JOIN PRINCESS MAGOGO ROAD AN	D JOIN R66 SO	UTH AND JOIN R68 TO BABANANGO, OFF-LOAD AT BABANANGO RETURN BACK TO ULUNDI PLAZA TAXI RANK USING THE SAME	
12.10	ROUTE. KZPRERC2797030 - ULUNDI TO MABEDLANA (LOCAL) FROM ULUNDI PLAZA TAXI RANK TURN RIGHT TO JOIN PRINCESS MAGOGO CROSS KING DINIZULU GO STRAIGHT AND TURN LEFT WITH INKOSI GUMEDE STREET WHICH BECOMES UMKHULUTSHANE STREET AND TURN TO JOIN P734 ROAD TO NDLOVANE HIGH SCHOOL ROAD GO STRAIGHT, LOADING AND OFFLOADING ALONG THE ROAD, TURN RIGHT ON THE RESERVOIR TANKS TOWARDS MHLAHLANE RESERVE LOADING AND OFFLOADING ALONG THE ROAD AND TURN BACK TO ULUNDI PLAZA TAXI RANK USING THE SAME ROUTE.				
12.11	FROM ULUNDI F	G THE ROAD STRAIGHT AND PASS MAQHINGA HIGH S	SCHOOL TURN	KING DINIZULU STRAIGHT TO MKHAZANE LOADING AND OFF- RIGHT TOWARDS GODLUMKHONTO PRIMARY SCHOOL AND TURN TURN BACK TO ULUNDI PLAZA TAXI RANK USING THE SAME	
12.12	FROM ULUNDI F	28 - ULUNDI TO UNIT A (LOCAL) 'LAZA TAXI RANK TURN RIGHT TO JOIN PRINCESS MA AD TURN LEFT TO JOIN MFOLOZI STREET AND TURN		RN LEFT TO JOIN KING DINIZULU STREET, TURN LEFT TO JOIN IDI PLAZA TAXI RANK USING THE SAME ROUTE.	
12.13	FROM ULUNDI F PASS UNIT C LC SECTION D AND	ADING AND OFF LOADING ALONG THE ROAD PASS, F TURN LEFT TO JOIN DR. DENNIS MADIDE STREET PF N RIGHT TO JON F.T MDLALOSE STREET LOADING AN	PRINCE DABULA ROCEEDING TO	T AND TURN LEFT JOIN KING ZWELITHINI STREET PROCEED AND AMANZI SCHOOL TURN RIGHT TO JOIN KING SHAKA STREET TO EMTHONJANENI STREET LOADING AND OFF LOADING ALONG G ALONG THE ROAD. TURN BACK TO ULUNDI PLAZA TAXI RANK	

		transport Department:	GAZETTE LGKZNG35-2023-NOV
<	South Land	Transport Province of KwaZulu-Natal	REGION: ALL
12.14	FROM ULUNDI F	G THE ROAD, PASS MAHLABATHINI PRI	PRINCESS MAGOGO AND TURN RIGHT TO JOIN KING DINIZULU ROAD LOADING AND OFF MARY SCHOOL TURN RIGHT TO JOIN P702 LOADING AND OFF LOADING ALONG THE ROAD TO ULUNDI PLAZA TAX RANK USING THE SAME ROUTE.
12.15	FROM ULUNDI F JOIN P244\MAYI PROCEED TO K LOADING ALON	WANE-MASHONA JUNCTION TURN RIG WAPHINDANGENE RESERVE LOADING	PRINCESS MAGOGO STREET AND TURN RIGHT TO JOIN KING DINIZULU AND TURN LEFT TO HT WITH D1721 TO NKONJENI HOSPITAL LOADING AND OFF LOADING ALONG THE ROAD AND OFF LOADING ALONG THE ROAD, PROCEED TO KWANGILAZI STORE LOADING AND OFF O VEZUNYAWO AND NOMDIYA AND TURN RIGHT WITH P244 BACK TO ULUNDI PLAZA TAXI
12.16	FROM ULUNDI F	PROCEED TO MHLAHLANE RESERVE	PRINCESS MAGOGO STREET AND TURN RIGHT TO JOIN KING DINIZULU STREET AND TURN LOADING AND OFF LOADING ALONG THE ROAD,PASS THWASANE HIGH SCHOOL PROCEED TO LONG THE ROAD AND TURN BACK TO ULUNDI PLAZA TAXI RANK USING THE SAME ROUTES.
12.17	FROM ULUNDI F RIGHT TO JOIN ROAD AND PRO ALONG THE RO LOMO RESERVE PROCEED WITH	P702 PROCEED AND PASS MASHONA, CEED TO XOLO LOADING AND OFF LO AD AND TURN LEFT TO XASANA RESEF E LOADING AND OFF LOADING ALONG ⁷ I P702 AND PASS LOMO CLINIC LOADIN	PRINCESS MAGOGO STREET AND TURN RIGHT TO JOIN KING DINIZULU HIGHWAY AND TURN PASS ST FRANSIS, PASS KWAVUTHELA RESERVE, LOADING AND OFF LOADING ALONG THE ADING ALONG THE ROAD PROCEED TO ISPHIVA RESERVELOMO LOADING AND OFF LOADING IVE LOADING AND OFF LOADING ALONG THE ROAD AND TURN BACK TO P702 PROCEED TO THE ROAD ,PROCEED TO ISIPHIVA RESERVE LOADING AND OFF LOADING ALONG THE ROAD G AND OFF LOADING ALONG THE ROAD AND PASS MTHUNZIWOXOLO SCHOOL PROCEED DAD AND TURN BACK TO ULUNDI PLAZA TAXI RANK USING THE SAME ROUTE.
12.18	FROM ULUNDI F RIGHT TO JOIN RESERVE LOAD	P702 AND PROCEED TO NTANDAKUWE	PRINCESS MAGOGO STREET AND TURN RIGHT TO JOIN KING DINIZULU HIGHWAY, TURN LA RESERVE LOADING AND OFF LOADING ALONG THE ROAD, PROCEED TO MANEKWANE JAD, PROCEED TO SANGOYANE RESERVE LOADING AND OFF LOADING AND OFF LOADING
12.19	FROM ULUNDI-F WITH P702 AND		PRINCESS MAGOOGO STREET AND TURN RIGHT TO JOIN KING DINIZULU AND TURN RIGHT ING AND OFF LOADING ALONG THE ROAD, PASS WELA PRIMARY SCHOOL AND TURN BACK
12.20	FROM ULUNDI -	20 - ULUNDI TO ZONDELA (LOCAL) - PLAZA TAXI RANK TURN LEFT TO JOIN NDE STREET, PASS KING MAGEBA PUB	I PRINCESS MAGOGO AND TURN LEFT TO JOIN KING ZWELITHINI ROAD, AND TURN RIGHT TO LIC SCHOOL AND BACK TO ULUNDIPLAZA TAXI RANK WITH SAME ROUTE.
12.21	FROM ULUNDI - KING CETSHWA	YO HIGHWAY\P700 TURN RIGHT TOWA	N PRINCESS MAGOGO STREET, AND TURN LEFT TO JOIN KING DINIZULU, TURN LEFT TO JOIN RDS THENGISANGAYE PRIMARY SCHOOL AND PASS THOKOZA STORE LOADING AND OFF ESERVE AND RETURN BACK WITH SAME ROUTE TO ULUNDI-PLAZA TAXI RANK.
12.22	FROM ULUNDI-F		PRINCESS MAGOGO STREET AND TURN LEFT TO JOIN KING DINIZULU AND TURN LEFT TO URN LEFT TO NDAYINI AND BACK TO JOIN P700 TOWARDS EZIHLABENI RESERVE AND BACK TO
12.23	FROM ULUNDI - NQUNQE PRIMA THE ROAD AND TURN BACK TO DINDI RESERVE LOADING ALON LOADING AND C LOADING ALON	RY SCHOOL, PASS MLABA TRIBAL AUT TURN BACK TO P700 TURN LEFT TO KI P700, TURN LEFT TO NTABANKULU REE WITH P700 LOADING AND OFF LOADIN G THE ROAD AND TURN BACK TO P700 OFF LOADING ALONG THE ROAD AND T	N PRINCESS MAGOGO AND TURN LEFT TO JOIN KING CETSHWAYO HIGHWAY IP700 PASS HORITY SCHOOL, TURN LEFT TO NTILINGWE RESERVE LOADING AND OFF LOADING ALONG VATHUTHU, PROCEED TO NKONJANE LOADING AND OFF LOADING ALONG THE ROAD, AND SERVE LOADING AND OFF LOADING ALONG THE ROAD. TURN BACK TO P700 PROCEED TO G ALONG THE ROAD, TURN RIGHT WITH D1702 TO NJOMELWANE RESERVE LOADING AND OFF PROCEED AND PASS NHLUNGWANE HIGH SCHOOL TURN LEFT TO ZILULWANE RESERVE JRN BACK TO P700 TURN RIGHT WITH D1733 TO NQULWANE RESERVE LOADING AND OFF ED AND TURN LEFT WITH HLUSHWANA PRIMARY SCHOOL TO BHEKIMBAZO RESERVE AND
12.24	FROM ULUNDI F	16 - ULUNDI TO OKHUKHO (LOCAL) PLAZA TAXI RANK TURN RIGHT TO JOIN ETSHWAYO\P700 PASS MGABABA RES DI PLAZA TAXI RANK USING THE SAME	PRINCESS MAGOGO STREET, AND TURN LEFT TO JOIN KING DINIZULU HIGHWAY AND TURN ERVE LOADING AND OFF LOADING ALONG THE ROAD PROCEED TO OKHUKHO MINE AND TURN ROUTE.
12.25	FROM ULUNDI F	RESERVE LOADING AND OFF LOADING	PRINCESS MAGOGO STREET AND TURN LEFT TO KING CETSHWAYO\P700 AND TURN RIGHT ALONG THE ROAD PASS TSHENILOLWAZI SCHOOL PROCEED TO DUMANENI AND PASS HOOL AND TURN BACK TO ULUNDI-PLAZA TAXI RANK USING THE SAME ROUTE.
12.26	FROM ULUNDI-F	YO AND TURN LEFT WITH D1700 PROC) ICESS MAGOGO STREET AND TURN LEFT TO KING DINIZULU HIGHWAY AND TURN LEFT TO EED TO HLOPHEKHULU TURN RIGHT TO D1715 PASS KWAGIJIMA STORE AND TURN BACK AND ACK TO ULUNDI-PLAZA TAXI RANK USING THE SAME ROUTE.
12.27	FROM ULUNDI F HIGHWAY PROC LOADING AND C P52/R66 AND TU TO EZIMFABENI ROAD, PROCEE LOADING ALON THULASIZWE RI HOSPITAL AND	SEED TO JOIN P522, PROCEED TO MAD/ OFF LOADING ALONG THE ROAD, PROC IRN LEFT WITH P487 TO KWACEZA PF RESERVE LOADING AND OFF LOADING D TO DAMBA RESERVE LOADING AND G THE ROAD, PROCEED TO KWA BRUSI SERVE LOADING AND OFF LOADING A	RIGHT TO JOIN PRINCESS MAGOGO STREET AND TURN RIGHT TO JOIN KING DINUZULU KA RESERVE LOADING AND OFF LOADING ALONG THE ROAD, PROCEED TO NDINDE RESERVE EED TO MAME RESERVE, LOADING AND OFF LOADING ALONG THE ROAD PROCEED WITH IOCEED TO PHANGODE RESERVE LOADING AND OFF LOADIND ALONG THE ROAD, PROCEED & ALONG THE ROAD, PROCEED TO DLABANE RESERVE LOADING AND OFF LOADING ALONG THE CADING ALONG THE ROAD, PROCEED TO NHLONGA RESERVE LOADING AND OFF LOADING ALONG THE ROAD, PROCEED TO NHLONGA RESERVE LOADING AND OFF I ESERVE LOADING AND OFF LOADING ALONG THE ROAD, TURN WITH D1722 TO LONG THE ROAD, PROCEED TO KWADUVELA RESERVE, AND TURN LEFT TO THULASIZWE CEED TO MPHONGOZINI SCHOOL LOADING AND OFF LOADING ALONG THE ROAD AND BACK TO
12.28	FROM ULUNDI-1 LEFT TO JOIN P KWAMAHLEZA F TO JOIN P704,F OGODWENI RES TURN BACK WIT	244 AND PROCEED PASS NKONJENI A RESERVE AND TURN RIGHT TO JOIN 22 ROCEED AND PASS IDLEBE STORE AN SERVE PROCEED TO D1718 AND TURN	CAL) RINCESS MAGOGO STREET AND TURN RIGHT TO JOIN KING DINIZULU HIGHWAY AND TURN REA, AND PROCEED TO MHLAHLANE RESERVE AND TURN RIGHT TO JOIN P704 PROCEED TO 92,PROCEED TO GOQO RESERVE, PROCEED TO KWANGENETSHENI RESERVE AND TURN BACK D TURN RIGHT TO D1718, PASS IDLEBE SCHOOL AND TURN RIGHT WITH 2939 PROCEED TO I RIGHT WITH P704 PASS MWELASE PRIMARY SCHOOL PROCEED TO MLOVU RESERVE AND TO ISITETEMU RESERVE LOADING AND OFF LOADING ALONG THE ROAD AND TURN BACK TO

		transport	GAZETTE
		Department:	LGKZNG35-2023-NOV
		Transport	REGION: ALL
	ASSAULUE SAUK	Province of KwaZulu-Natal	REGION. ALL
12.29	FROM ULUNDI P TO P522 PASS N ROAD PROCEE LOADING AND C	DINDE RESERVE PROCEED PASS KWAMA D PASS SONKESHANA PRIMARY SCHOOL FF LOADING ALONG THE ROAD PROCEED	INCESS MAGOGO STREET AND TURN RIGHT TO JOIN KING DINIZULU HIGHWAY PROCEED ME TURN LEFT WITH D1820 TO OSUTU RESERVE LOADING AND OFF LOADING ALONG THE LOADING AND OFF LOADING ALONG THE ROAD ,PROCEED AND PASS OSUTHU SCHOOL AND PASS QUEEN KAMSWELI SCHOOL LOADING AND OFF LOADING ALONG THE ROAD I LOADING ALONG THE ROAD AND TURN BACK TO ULUNDI PLAZA TAXI RANK USING THE
12.30	FROM ULUNDI P TURN RIGHT TO LANDULWAZI PF	JOIN R34 LOADING AND OFF LOADING AL RIMARY SCHOOL AND PROCEED TO ESIGC RIMARY SCHOOL LOADING AND OFF LOAD	N PRINCESS MAGOGO STREET AND TURN LEFT TO JOIN KING DINIZULU HIGHWAY AND ONG THE ROAD PROCEED AND PASS MAKHOSINI RESERVE AND TURN RIGHT TO DIPHOLA RESERVE LOADING AND OFF LOADING ALONG THE ROAD, PROCEED AND PASS ING ALONG THE ROAD AND TURN BACK TO ULUNDI PLAZA TAXI RANK USING THE SAME
12.31	FROM ULUNDI P PROCEED TO UI PROCEED AND (STORE LOADING LOADING ALONG PENTECOSTAL (LUNDI 19 WITH P52 AND TURN RIGHT TO J CROSS MAPHOMA BRIDGE PASS MPOFAZ. § AND OFF LOADING ALONG THE ROAD PF 3 THE ROAD AND TURN LEFT PASS MPUN CHURCH LOADING AND OFF LOADING ALC	N PRINCESS MAGOGO STREET AND TURN LEFT TO JOIN KING DINIZULU HIGHWAY OIN R34, PROCEED TO EMAKHOSINI RESERVE LOADING AND OFF LOADING ALONG THE ANA CRÈCHE PROCEED TO P47 AND TURN RIGHT TO DENNY DALTON PASS MDUMEZWENI ROCEED AND TURN RIGHT WITH PASS BUHLEBELANGA SCHOOL LOADING AND OFF GAMHLOPHE POLICE STATION LOADING AND OFF LOADING ALONG THE ROAD PASS NIG THE ROAD PROCEED WITH D 3142 LOADING AND OFF LOADING ALONG THE ROAD AND JE AND TURN BACK TO ULUNDI-PLAZA TAXI RANK USING THE SAME ROUTE.
12.32	FROM ULUNDI – PROCEED TO UI OFF LOADING A PROCEED TO P2	LUNDI 19 WITH R 66 TO JOIN R34 PASS EM LONG THE ROAD PROCEED WITH P432 TO 250,LOADING AND OFF LOADING ALONG TI	ANCE) DIN PRINCESS MAGOGO STREET AND TURN LEFT TO JOIN KING DINIZULU HIGHWAY, AND AKHOSINI RESERVE AND TURN LEFT TO BABANANGO RESERVE WITH P432 LOADING AND BABANAGO PASS KONINGSDAL FARM PROCEED AND CROSS MPEMBENI BRIDGE HE ROAD TURN RIGHT TO JOIN P48 PROCEED TO BABANANGO LOADING AND OFF LOADING TO BABANANGO TAXI RANK AND TURN BACK TO ULUNDIPLAZA TAXI RANK USING THE
12.33	FROM ULUNDI-F TO JOIN P522,PF LOADING ALONG LEFT TO KWA-C LOADING AND C DAMBA RESERV PROCEED TO KU LOADING ALONG	ROCEED TO MADAKA RESERVE LOADING, 5 THE ROAD, PROCEED TO MAME RESERVE EZA PROCEED TO PHANGODE RESERVE L FF LOADING ALONG THE ROAD, PROCEEL E LOADING AND OFF LOADING ALONG TH WA-BRUSH RESERVE LOADING AND OFF L	INCESS MAGOCO STREET AND TURN RIGHT TO JOIN KING DINIZULU HIGHWAY PROCEED AND OFF LOADING ALONG THE ROAD, PROCEED TO NDINDE RESERVE LOADING AND OFF FC, LOADING AND OFF LOADING ALONG THE ROAD PROCEED WITH P522\ R66 AND TURN OADING AND OFF LOADING ALONG THE ROAD, PROCEED TO EZIMFABENI RESERVE, JOING AND OFF LOADING ALONG THE ROAD, PROCEED TO EZIMFABENI RESERVE, JOID CLABANE RESERVE LOADING AND OFF LOADING ALONG THE ROAD, PROCEED TO E ROAD, PROCEED TO NHLONGA RESERVE LOADING AND OFF LOADING ALONG THE ROAD, OADING ALONG THE ROAD, TURN WITH D172 TO THULASIZWE RESERVE LOADING AND OFF IESERVE PROCEED TO P487 TURN RIGHT TO JOIN R34. TURN RIGHT AND PROCEED TO
12.34	FROM ULUNDI P		NCESS MAGOGO STREET AND TURN LEFT TO JOIN KING DINUZULU AND TURN LEFT TO CEED TO DUMANENI RESERVE LOADING AND OFFLOADING AND BACK THROUGH THE SAME
12.35	FROM ULUNDI T ULUNDI 19 AND 1		MAGOGO AND TURN LEFT TO JOIN KING DINIZULU HIGHWAY JOIN R66, PROCEED TO TURN LEFT TO JOIN R33, TURN LEFT AND PROCEED WITH R33 TO DUNDEE AND TURN RIGHT
12.36	FROM ULUNDI P JOIN R34 PROCE	EED AND TURN LEFT TO JOIN R 33 AND TU 183 TURN LEFT TO JOIN N11 TURN RIGHT	NCE) INCESS MAGOGO TURN LEFT TO JOIN KING DINUZULU HIGHWAY JOIN R66 TURN RIGHT TO IRN LEFT PROCEED AND TURN RIGHT AT BLOOD RIVER INTERSECTION, PROCEED TURN TO JOIN ALLEN STREET JOIN MURCHISON STREET AND TURN TO NEWCASTLE TAXI RANK (UP PASSENGERS AND RETURN TO ULUNDI USING THE SAME ROUTE.
12.37	FROM ULUNDI T 19 TURN RIGHT	TO JOIN R34, PROCEED TO R33, PROCEEL	CE) IS MAGOGO_STREET, TURN LEFT_TO JOIN KING DINUZULU HIGHWAY, PROCEED TO ULUNDI D TO DUNDEE PROCEED TO R602, PROCEED TO N11 BECOMING NEWCASTLE ROAD, OFF LOADING AND LOADING AND_BACK TO ULUNDI USING THE SAME ROUTE.

		transport Department: Transport Province of KwaZulu-Natal		GAZETTE LGKZNG35-2023-NOV REGION: ALL
1)	Application Nun	nber: APP0164372	2)	Gazette Number: LGKZNG35-2023-NOV
3)	Applicant: SD Z ID NO. 81032757 Association: MA		4)	Applicant Address: PO BOX 16 MAHLABATHINI 3865
5)	Existing Licence ID NO. 44060301	e Holder: E ZULU 51083	6)	Existing Licence Holder Address: P O BOX 16 MAHLABATHINI
7)	Type of applicat	ion: DECEASED TRANSFER AND NEW OPERATING	8)	3865 Operating Licence Number: LGKZN0803000894
9)	Vehicle Type: M	INIBUS	10)	1 X 15 (SEATED) + 0 (STANDING)
11)	Region: ZULULA	ND		
12.1	FROM ULUNDI P BIYELA STREET	0051905 - ULUNDI TO EMPANGENI LAZA TAXI RANK JOIN PRINCESS MAGOGO ROAD AND PRC TO OK TAXI RANK, OFFLOADING AND LOADING , REJOIN R IK USING THE SAME ROUTE.	OCEED T 34 TO M	O KIND DINIZULU HIGHWAY (R66) AND JOIN R34 AND TURN INTO AXWELL OLD TAXI RANK LOAD AND OFF-LOAD. RETURN TO ULUNDI
12.2	FROM ULUNDI P	0051906 - ULUNDI TO MELMOTH LAZA TAXI RANK JOIN PRINCESS MAGOGO ROAD AND PRC N LEFT INTO VICTORIA STREET INTO MELMOTH TAXI RANK.	OCEED T . RETUF	O KIND DINIZULU HIGHWAY (R66) AND JOIN R34, TURN LEFT TO RN TO ULUNDI PLAZA TAXI RANK USING THE SAME ROUTE.
12.3	FROM ULUNDI P	051908 - ULUNDI TO NONGOMA LAZA TAXI RANK JOIN PRINCESS MAGOGO ROAD AND PRC DFF-LOAD AND LOAD. RETURN TO ULUNDI PLAZA TAXI RAN		O KIND DINIZULU HIGHWAY, TURN RIGHT INTO R66 AND PROCEED G THE SAME ROUTE.
12.4	FROM ULUNDI P	0051913 - ULUNDI TO NKANDLA LAZA TAXI RANK JOIN PRINCESS MAGOGO ROAD AND JOIN KANDLA TAXI RANK, OFF-LOAD AND LOAD. RETURN TO ULI		DUTH AND JOIN R68 NORTH. TURN LEFT INTO NKANDLA ROAD AND AZA TAXI RANK USING THE SAME ROUTE.

		transport Department: Transport Province of KwaZulu-Natal		GAZETTE LGKZNG35-2023-NOV REGION: ALL
1)	Application Num	ber: APP0161778	2)	Gazette Number: LGKZNG35-2023-NOV
3)	Applicant: TR LA	ANGA	4)	Applicant Address: PO. BOX 1099 ULUNDI 3838
5)	Existing Licence ID NO. NOT APP	Holder: NOT APPLICABLE LICABLE	6)	Existing Licence Holder Address: NOT APPLICABLE
7)	Type of applicat	ion: ADD AUTHORISATIONS/ROUTES	8)	Operating Licence Number: LGKZN0803001491
9) 11)	Vehicle Type: M Region: ZULULA		10)	1 X 15 (SEATED) + 0 (STANDING)
12.1	KZPRERC279703 FROM ULUNDI P GUMEDE STREE LOADING AND O OFFLOADING AL KZPRERC279707	0 - ULUNDI TO MABEDLANA (LOCAL) LAZA TAXI RANK TURN RIGHT TO JOIN PRINCESS MAG T WHICH BECOMES UMKHULUTSHANE STREET AND TL FFLOADING ALONG THE ROAD, TURN RIGHT ON THE R ONG THE ROAD AND TURN BACK TO ULUNDI PLAZA TA '9 - ULUNDI TO MKHAZANA (LOCAL)	JRN TO JOIN ESERVOIR T XI RANK US	
	LOADING ALONG BACK TOWARDS ROUTE.	THE ROAD STRAIGHT AND PASS MAQHINGA HIGH SCI WHITE UMFOLOZI BRIDGE TOWARDS KWAMJIBHA RES	HOOL TURN	RIGHT TOWARDS GODLUMKHONTO PRIMARY SCHOOL AND TURN FURN BACK TO ULUNDI PLAZA TAXI RANK USING THE SAME
12.3	FROM ULUNDI P	28 - ULUNDI TO UNIT A (LOCAL) LAZA TAXI RANK TURN RIGHT TO JOIN PRINCESS MAG(ND TURN LEFT TO JOIN MFOLOZI STREET AND TURN BA	OGO AND TU ACK TO ULUI	RN LEFT TO JOIN KING DINIZULU STREET, TURN LEFT TO JOIN IDI PLAZA TAXI RANK USING THE SAME ROUTE.
12.4	FROM ULUNDI P PASS UNIT C LO SECTION D AND	ADING AND OFF LOADING ALONG THE ROAD PASS, PRI TURN LEFT TO JOIN DR. DENNIS MADIDE STREET PRO I RIGHT TO JON F.T MDLALOSE STREET LOADING AND	INCE DABUL	T AND TURN LEFT JOIN KING ZWELITHINI STREET PROCEED AND AMANZI SCHOOL TURN RIGHT TO JOIN KING SHAKA STREET TO DEMTHONJANENI STREET LOADING AND OFF LOADING ALONG G ALONG THE ROAD. TURN BACK TO ULUNDI PLAZA TAXI RANK
12.5	FROM ULUNDI P LOADING ALONO		URN RIGHT	IRN RIGHT TO JOIN KING DINIZULU ROAD LOADING AND OFF TO JOIN P702 LOADING AND OFF LOADING ALONG THE ROAD K USING THE SAME ROUTE.
12.6	FROM ULUNDI P JOIN P244\MAYI\ PROCEED TO K\	VANE-MASHONA JUNCTION TURN RIGHT WITH D1721 T VAPHINDANGENE RESERVE LOADING AND OFF LOADIN 3 THE ROAD, PROCEED WITH D1717 TO VEZUNYAWO A	O NKONJEN NG ALONG T	ET AND TURN RIGHT TO JOIN KING DINIZULU AND TURN LEFT TO HOSPITAL LOADING AND OFF LOADING ALONG THE ROAD HE ROAD, PROCEED TO KWANGILAZI STORE LOADING AND OFF A AND TURN RIGHT WITH P244 BACK TO ULUNDI PLAZA TAXI
12.7	FROM ULUNDI P LEFT WITH P244	PROCEED TO MHLAHLANE RESERVE LOADING AND OF	FF LOADING	I AND TURN RIGHT TO JOIN KING DINIZULU STREET AND TURN ALONG THE ROAD,PASS THWASANE HIGH SCHOOL PROCEED TO BACK TO ULUNDI PLAZA TAXI RANK USING THE SAME ROUTES.
12.8	FROM ULUNDI P RIGHT TO JOIN F ROAD AND PRO ALONG THE RO LOMO RESERVE PROCEED WITH	2702 PROCEED AND PASS MASHONA, PASS ST FRANSIS CEED TO XOLO LOADING AND OFF LOADING ALONG TH ND AND TURN LEFT TO XASANA RESERVE LOADING ANI LOADING AND OFF LOADING ALONG THE ROAD .PROC	S, PASS KW/ HE ROAD PF D OFF LOAD CEED TO ISIF DING ALONG	T AND TURN RIGHT TO JOIN KING DINIZULU HIGHWAY AND TURN AVUTHELA RESERVE, LOADING AND OFF LOADING ALONG THE IOCEED TO ISPHIVA RESERVELOMO LOADING AND OFF LOADING ING ALONG THE ROAD AND TURN BACK TO P702 PROCEED TO HIVA RESERVE LOADING AND OFF LOADING ALONG THE ROAD THE ROAD AND PASS MTHUNZIWOXOLO SCHOOL PROCEED INDI PLAZA TAXI RANK USING THE SAME ROUTE.
12.9	FROM ULUNDI P RIGHT TO JOIN F RESERVE LOAD	P702 AND PROCEED TO NTANDAKUWELA RESERVE LOA	ADING AND (O SANGOYA	T AND TURN RIGHT TO JOIN KING DINIZULU HIGHWAY, TURN DFF LOADING ALONG THE ROAD, PROCEED TO MANEKWANE NE RESERVE LOADING AND OFF LOADING AND OFF LOADING E ROUTE.
12.10	FROM ULUNDI-P WITH P702 AND			ET AND TURN RIGHT TO JOIN KING DINIZULU AND TURN RIGHT IG THE ROAD, PASS WELA PRIMARY SCHOOL AND TURN BACK
12.11	FROM ULUNDI -			JRN LEFT TO JOIN KING ZWELITHINI ROAD, AND TURN RIGHT TO LUNDI –PLAZA TAXI RANK WITH SAME ROUTE.
12.12	JOIN KING MPANDE STREET, PASS KING MAGEBA PUBLIC SCHOOL AND BACK TO ULUNDI –PLAZA TAXI RANK WITH SAME ROUTE. KZPRERC2797569 - ULUNDI TO THOKOZA (LOCAL) FROM ULUNDI – PLAZA TAXI RANK TURN RIGHT TO JOIN PRINCESS MAGOGO STREET, AND TURN LEFT TO JOIN KING DINIZULU, TURN LEFT TO JOIN KING CETSHWAYO HIGHWAYIP700 TURN RIGHT TOWARDS THENGISANGAYE PRIMARY SCHOOL AND PASS THOKOZA STORE LOADING AND OFF LOADING ALONG THE ROAD PROCEED TO THOKOZA RESERVE AND RETURN BACK WITH SAME ROUTE TO ULUNDI-PLAZA TAXI RANK.			
12.13	FROM ULUNDI-P JOIN KING CETS	8 - ULUNDI TO EZIHLABENI (LOCAL) LAZA TAXI RANK TURN RIGHT TO JOIN PRINCESS MAG HWAYOIP700 PASS ONDINI MUSEUM TURN LEFT TO NC AXI RANK WITH SAME ROUTE.	OGO STREE DAYINI AND E	T AND TURN LEFT TO JOIN KING DINIZULU AND TURN LEFT TO IACK TO JOIN P700 TOWARDS EZIHLABENI RESERVE AND BACK TO

		transport Department: Transport Province of KwaZulu-Natal	GAZETTE LGKZNG35-2023-NOV REGION: ALL
12.14	FROM ULUNDI - NQUNQE PRIMA THE ROAD AND TURN BACK TO DINDI RESERVE LOADING ALONG LOADING AND C LOADING ALONG	RY SCHOOL, PASS MLABA TRIBAL AUTHORIT TURN BACK TO P700 TURN LEFT TO KWATHL 7700, TURN LEFT TO NTABANKULU RESERVE WITH P700 LOADING AND OFF LOADING ALO 5 THE ROAD AND TURN BACK TO P700 PROC FF LOADING ALONG THE ROAD AND TURN B	CESS MAGOGO AND TURN LEFT TO JOIN KING CETSHWAYO HIGHWAY \P700 PASS Y SCHOOL, TURN LEFT TO NTILINGWE RESERVE LOADING AND OFF LOADING ALONG THU, PROCEED TO NKONJANE LOADING AND OFF LOADING ALONG THE ROAD, AND LOADING AND OFF LOADING ALONG THE ROAD. TURN BACK TO P700 PROCEED TO NG THE ROAD, TURN RIGHT WITH D1702 TO NJOMELWANE RESERVE LOADING AND OFF ED AND PASS NHLUNGWANE HIGH SCHOOL TURN LEFT TO ZILULWANE RESERVE SCK TO P700 TURN RIGHT WITH D1733 TO NQULWANE RESERVE LOADING AND OFF ND TURN LEFT WITH HLUSHWANA PRIMARY SCHOOL TO BHEKIMBAZO RESERVE AND
12.15	FROM ULUNDI P LEFT TO KING C		ESS MAGOGO STREET, AND TURN LEFT TO JOIN KING DINIZULU HIGHWAY AND TURN OADING AND OFF LOADING ALONG THE ROAD PROCEED TO OKHUKHO MINE AND TURN
12.16	FROM ULUNDI P TO DUMANENI R	ESERVE LOADING AND OFF LOADING ALONG	ESS MAGOGO STREET AND TURN LEFT TO KING CETSHWAYO/P700 AND TURN RIGHT I THE ROAD PASS TSHENILOLWAZI SCHOOL PROCEED TO DUMANENI AND PASS AND TURN BACK TO ULUNDI-PLAZA TAXI RANK USING THE SAME ROUTE.
12.17	FROM ULUNDI-P KING CETSHWA	YO AND TURN LEFT WITH D1700 PROCEED TO	MAGOGO STREET AND TURN LEFT TO KING DINIZULU HIGHWAY AND TURN LEFT TO D HLOPHEKHULU TURN RIGHT TO D1715 PASS KWAGIJIMA STORE AND TURN BACK AND D ULUNDI-PLAZA TAXI RANK USING THE SAME ROUTE.
12.18	FROM ULUNDI P HIGHWAY PROC LOADING AND C P52/R66 AND TU TO EZIMFABENI ROAD, PROCEEI LOADING ALONG THULASIZWE RE HOSPITAL AND	EED TO JOIN P522, PROCEED TO MADAKA RE FF LOADING ALONG THE ROAD, PROCEED T RN LEFT WITH P487 TO KWACEZA PROCEE RESERVE LOADING AND OFF LOADING ALON D TO DAMBA RESERVE LOADING AND OFF LO G THE ROAD, PROCEED TO KWA BRUSH RESE SERVE LOADING AND OFF LOADING ALONG	TO JOIN PRINCESS MAGOGO STREET AND TURN RIGHT TO JOIN KING DINUZULU SERVE LOADING AND OFF LOADING ALONG THE ROAD, PROCEED TO NDINDE RESERVE D MAME RESERVE, LOADING AND OFF LOADING ALONG THE ROAD PROCEED WITH D TO PHANGODE RESERVE LOADING AND OFF LOADING ALONG THE ROAD, PROCEED G THE ROAD,PROCEED TO DLABANE RESERVE LOADING AND OFF LOADING ALONG THE ADING ALONG THE ROAD, PROCEED TO NHLONGA RESERVE LOADING AND OFF RVE LOADING AND OFF LOADING ALONG THE ROAD, TURN WITH D1722 TO THE ROAD, PROCEED TO KWADUVELA RESERVE, AND TURN LEFT TO THULASIZWE TO MPHONGOZINI SCHOOL LOADING AND OFF LOADING ALONG THE ROAD, PROCEED TO
12.19	FROM ULUNDI-T LEFT TO JOIN P2 KWAMAHLEZA R TO JOIN P704,P OGODWENI RES TURN BACK WIT	244 AND PROCEED PASS NKONJENI AREA, A LESERVE AND TURN RIGHT TO JOIN 2292,PRG ROCEED AND PASS IDLEBE STORE AND TUR LERVE PROCEED TO D1718 AND TURN RIGH	SS MAGOGO STREET AND TURN RIGHT TO JOIN KING DINIZULU HIGHWAY AND TURN ND PROCEED TO MHLAHLANE RESERVE AND TURN RIGHT TO JOIN P704 PROCEED TO ICEED TO GOQO RESERVE, PROCEED TO KWANGENETSHENI RESERVE AND TURN BACK N RIGHT TO D1718, PASS IDLEBE SCHOOL AND TURN RIGHT WITH 2293 PROCEED TO I WITH P704 PASS MWELASE PRIMARY SCHOOL PROCEED TO MLOVU RESERVE AND ETEMU RESERVE LOADING AND OFF LOADING ALONG THE ROAD AND TURN BACK TO
12.20	FROM ULUNDI P TO P522 PASS N ROAD PROCEE LOADING AND C	DINDE RESERVE PROCEED PASS KWAMAME D PASS SONKESHANA PRIMARY SCHOOL LO/ FF LOADING ALONG THE ROAD PROCEED AN	ESS MAGOGO STREET AND TURN RIGHT TO JOIN KING DINIZULU HIGHWAY PROCEED TURN LEFT WITH D1820 TO OSUTU RESERVE LOADING AND OFF LOADING ALONG THE NDING AND OFF LOADING ALONG THE ROAD ,PROCEED AND PASS OSUTHU SCHOOL ID PASS QUEEN KAMSWELI SCHOOL LOADING AND OFF LOADING ALONG THE ROAD ADING ALONG THE ROAD AND TURN BACK TO ULUNDI PLAZA TAXI RANK USING THE
12.21	FROM ULUNDI P TURN RIGHT TO LANDULWAZI PF	JOIN R34 LOADING AND OFF LOADING ALON RIMARY SCHOOL AND PROCEED TO ESIGODI RIMARY SCHOOL LOADING AND OFF LOADING	RINCESS MAGOGO STREET AND TURN LEFT TO JOIN KING DINIZULU HIGHWAY AND G THE ROAD PROCEED AND PASS MAKHOSINI RESERVE AND TURN RIGHT TO HOLA RESERVE LOADING AND OFF LOADING ALONG THE ROAD, PROCEED AND PASS ALONG THE ROAD AND TURN BACK TO ULUNDI PLAZA TAXI RANK USING THE SAME
12.22	FROM ULUNDI P PROCEED TO UI PROCEED AND (STORE LOADING LOADING ALONG PENTECOSTAL (LUNDI 19 WITH P52 AND TURN RIGHT TO JOIN CROSS MAPHOMA BRIDGE PASS MPOFAZAN. 6 AND OFF LOADING ALONG THE ROAD PROC 3 THE ROAD AND TURN LEFT PASS MPUNGAL CHURCH LOADING AND OFF LOADING ALONG	RINCESS MAGOGO STREET AND TURN LEFT TO JOIN KING DINIZULU HIGHWAY R34, PROCEED TO EMAKHOSINI RESERVE LOADING AND OFF LOADING ALONG THE CRÈCHE PROCEED TO P47 AND TURN RIGHT TO DENNY DALTON PASS MDUMEZWENI EED AND TURN RIGHT WITH PASS BUHLEBELANGA SCHOOL LOADING AND OFF IHLOPHE POLICE STATION LOADING AND OFF LOADING ALONG THE ROAD PASS THE ROAD PROCEED WITH D 3142 LOADING AND OFF LOADING ALONG THE ROAD AND ND TURN BACK TO ULUNDI-PLAZA TAXI RANK USING THE SAME ROUTE.
12.23	FROM ULUNDI – PROCEED TO UI OFF LOADING A PROCEED TO P2	LUNDI 19 WITH R 66 TO JOIN R34 PASS EMAK LONG THE ROAD PROCEED WITH P432 TO BA 250,LOADING AND OFF LOADING ALONG THE	CE) PRINCESS MAGOGO STREET AND TURN LEFT TO JOIN KING DINIZULU HIGHWAY, AND HOSINI RESERVE AND TURN LEFT TO BABANANGO RESERVE WITH P432 LOADING AND BANAGO PASS KONINGSDAL FARM PROCEED AND CROSS MPEMBENI BRIDGE ROAD TURN RIGHT TO JOIN P48 PROCEED TO BABANANGO LOADING AND OFF LOADING BABANANGO TAXI RANK AND TURN BACK TO ULUNDI –PLAZA TAXI RANK USING THE
12.24	FROM ULUNDI-F TO JOIN P522,PF LOADING ALONG LEFT TO KWA-C LOADING AND C DAMBA RESERV PROCEED TO KU LOADING ALONG	ROCEED TO MADAKA RESERVE LOADING ANI 3 THE ROAD, PROCEED TO MAME RESERVE, 22A PROCEED TO PHANGODE RESERVE LOA FF LOADING ALONG THE ROAD, PROCEED T E LOADING AND OFF LOADING ALONG THE F WA-BRUSH RESERVE LOADING AND OFF LOA	ESS MAGOGO STREET AND TURN RIGHT TO JOIN KING DINIZULU HIGHWAY PROCEED 0 OFF LOADING ALONG THE ROAD, PROCEED TO NDINDE RESERVE LOADING AND OFF LOADING AND OFF LOADING ALONG THE ROAD PROCEED WITH P522 R66 AND TURN DING AND OFF LOADING ALONG THE ROAD, PROCEED TO EZIMFABENI RESERVE, D LIABANE RESERVE LOADING ALONG THE ROAD, ROCEED TO ZIMFABENI RESERVE D DLABANE RESERVE LOADING AND OFF LOADING ALONG THE ROAD, PROCEED TO OAD, PROCEED TO NHLONGA RESERVE LOADING AND OFF LOADING ALONG THE ROAD, DING ALONG THE ROAD, TURN WITH D172 TO THULASIZWE RESERVE LOADING AND OFF ERVE PROCEED TO P487 TURN RIGHT TO JOIN R34, TURN RIGHT AND PROCEED TO
12.25	KZPRERC279825 FROM ULUNDI P	55 - ULUNDI TO DUMANENI (LOCAL) LAZA TAX RANK TURN RIGHT TO JOIN PRINC	ESS MAGOGO STREET AND TURN LEFT TO JOIN KING DINUZULU AND TURN LEFT TO ED TO DUMANENI RESERVE LOADING AND OFFLOADING AND BACK THROUGH THE SAME





LGKZNG35-2023-NOV

REGION: ALL

 12.26
 KZPRERC2798304 - ULUNDI TO DUNDEE (LONG DISTANCE)

 FROM ULUNDI TAXI RANK TURN RIGHT TO JOIN PRINCESS MAGOGO AND TURN LEFT TO JOIN KING DINIZULU HIGHWAY JOIN R66, PROCEED TO ULUNDI 19 AND TURN RIGHT TO JOIN R34 PROCEED AND TURN LEFT TO JOIN R33, TURN LEFT AND PROCEED WITH R33 TO DUNDEE AND TURN RIGHT TAXI RANK. OFFLOAD AND LOAD PASSENGERS BACK TO ULUNDI USING THE SAME ROUTE.

 12.27
 KZPRERC2798402 - ULUNDI TO LADYSMITH (LONG DISTANCE)

 FROM ULUNDI TAXI RANK TURN RIGHT TO JOIN PRINCESS MAGOGO STREET, TURN LEFT TO JOIN KING DINUZULU HIGHWAY, PROCEED TO ULUNDI 19 TURN RIGHT TO JOIN R34, PROCEED TO DO JOIN PRINCESS MAGOGO STREET, TURN LEFT TO JOIN KING DINUZULU HIGHWAY, PROCEED TO ULUNDI 19 TURN RIGHT TO JOIN R34, PROCEED TO R30, PROCEED TO R602, PROCEED TO N11 BECOMING NEWCASTLE ROAD, PROCEED TO LADYSMITH TAXI RANK ON QUEEN STREET OFF LOADING AND LOADING AND BACK TO ULUNDI USING THE SAME ROUTE.

ð	transport		GAZETTE	
Z	Transport Province of KwaZulu-Natal		REGION: ALL	
1)	Application Number: APP0164175	2)	Gazette Number: LGKZNG35-2023-NOV	
3)	Applicant: SG SHANGASE ID NO. 5710230761081 Association: MAHLABATHINI-ULUNDI TRANS. ASSOCIATION	4)	Applicant Address: P O BOX 913 ULUNDI 3838	
5)	Existing Licence Holder: NOT APPLICABLE ID NO. NOT APPLICABLE	6)	Existing Licence Holder Address: NOT APPLICABLE	
7)	Type of application: ADD AUTHORISATIONS/ROUTES	8)	Operating Licence Number: LGKZN0803001654	
9) 11)	Vehicle Type: MINIBUS Region: ZULULAND	10)	1 X 15 (SEATED) + 0 (STANDING)	
12.1	KZPRERC2797030 - ULUNDI TO MABEDLANA (LOCAL) FROM ULUNDI PLAZA TAXI RANK TURN RIGHT TO JOIN PRINCESS MA GUMEDE STREET WHICH BECOMES UMKHULUTSHANE STREET AND LOADING AND OFFLOADING ALONG THE ROAD, TURN RIGHT ON THE OFFLOADING ALONG THE ROAD AND TURN BACK TO ULUNDI PLAZA	TURN TO JOIN RESERVOIR T	P734 ROAD TO NDLOVANE HIGH SCHOOL ROAD.GO STRAIGHT, ANKS TOWARDS MHLAHLANE RESERVE LOADING AND	
12.2	KZPRERC2797079 - ULUNDI TO MKHAZANA (LOCAL) FROM ULUNDI PLAZA TAXI RANK TURN RIGHT TO JOIN PRINCESS MA LOADING ALONG THE ROAD STRAIGHT AND PASS MAQHINGA HIGH S BACK TOWARDS WHITE UMFOLOZI BRIDGE TOWARDS KWAMJIBHA R ROUTE.	CHOOL TURN	RIGHT TOWARDS GODLUMKHONTO PRIMARY SCHOOL AND TURN	
12.3	KZPRERC2797128 - ULUNDI TO UNIT A (LOCAL) FROM ULUNDI PLAZA TAXI RANK TURN RIGHT TO JOIN PRINCESS MA MNYAMANA ROAD TURN LEFT TO JOIN MFOLOZI STREET AND TURN.			
12.4	KZPRERC2797177 - ULUNDI TO UNIT C & D (LOCAL) FROM ULUNDI PLAZA TAXI RANK TURN RIGHT TO JOIN PRINCESS MA PASS UNIT C LOADING AND OFF LOADING ALONG THE ROAD PASS, F SECTION D AND TURN LEFT TO JOIN DR. DENNIS MADIDE STREET PF THE ROAD TURN RIGHT TO JON F.T MDLALOSE STREET LOADING AN USING THE SAME ROUTE.	GOGO STREE PRINCE DABUL	T AND TURN LEFT JOIN KING ZWELITHINI STREET PROCEED AND AMANZI SCHOOL TURN RIGHT TO JOIN KING SHAKA STREET TO EMTHONJANENI STREET LOADING AND OFF LOADING ALONG	
12.5	KZPRERC2797226 - ULUNDI TO MASHONA (LOCAL) FROM ULUNDI PLAZA TAXI RANK TURN RIGHT TO JOIN PRINCESS MA LOADING ALONG THE ROAD, PASS MAHLABATHINI PRIMARY SCHOOL PROCEED TO ST. FRANCIS HOSPITAL AND TURN BACK TO ULUNDI PL	TURN RIGHT	TO JOIN P702 LOADING AND OFF LOADING ALONG THE ROAD	
12.6	KZPRERC2797275 - ULUNDI TO NKONJENI (LOCAL) FROM ULUNDI PLAZA TAXI RANK TURN RIGHT TO JOIN PRINCESS MA JOIN P244/MAYIWANE-MASHONA JUNCTION TURN RIGHT WITH D1721 PROCEED TO KWAPHINDANGENE RESERVE LOADING AND OFF LOAD LOADING ALONG THE ROAD, PROCEED WITH D1717 TO VEZUNYAWC RANK USING THE SAME ROUTE.	TO NKONJENI	HOSPITAL LOADING AND OFF LOADING ALONG THE ROAD HE ROAD, PROCEED TO KWANGILAZI STORE LOADING AND OFF	
12.7	KZPRERC2797324 - ULUNDI TO NHLAZATSHE (LOCAL) FROM ULUNDI PLAZA TAXI RANK TURN RIGHT TO JOIN PRINCESS MA LEFT WITH P244 PROCEED TO MHLAHLANE RESERVE LOADING AND NHLAZATSHE RESERVE LOADING AND OFF LOADING ALONG THE RO	OFF LOADING	ALONG THE ROAD, PASS THWASANE HIGH SCHOOL PROCEED TO	
12.8	KZPRERC2797373 - ULUNDI TO XOLO \ LOMO (LOCAL) FROM ULUNDI PLAZA TAXI RANK TURN RIGHT TO JOIN PRINCESS MA RIGHT TO JOIN P702 PROCEED AND PASS MASHONA, PASS ST FRAN ROAD AND PROCEED TO XOLO LOADING AND OFF LOADING ALONG ALONG THE ROAD AND TURN LEFT TO XASANA RESERVE LOADING A LOMO RESERVE LOADING AND OFF LOADING ALONG THE ROAD PRO PROCEED WITH P702 AND PASS LOMO CLINIC LOADING AND OFF LO WITHP702 LOADING AND OFF LOADING ALONG THE ROAD AND TURN	SIS, PASS KWA THE ROAD PR ND OFF LOAD DCEED TO ISIP ADING ALONG	AVUTHELA RESERVE, LOADING AND OFF LOADING ALONG THE COCEED TO ISPHIVA RESERVELOMO LOADING AND OFF LOADING ING ALONG THE ROAD.AND TURN BACK TO P702 PROCEED TO HIVA RESERVE LOADING AND OFF LOADING ALONG THE ROAD THE ROAD AND PASS MTHUNZIWOXOLO SCHOOL PROCEED	
12.9	KZPRERC2797422 - ULUNDI TO NTANDAKUWELA (LOCAL). FROM ULUNDI PLAZA TAXI RANK TURN RIGHT TO JOIN PRINCESS MA RIGHT TO JOIN P702 AND PROCEED TO NTANDAKUWELA RESERVE RESERVE LOADING AND OFF LOADING ALONG THE ROAD, PROCEED ALONG THE ROAD AND TURN BACK TO ULUNDIPLAZA TAXI RANK U	OADING AND O	OFF LOADING ALONG THE ROAD, PROCEED TO MANEKWANE NE RESERVE LOADING AND OFF LOADING AND OFF LOADING	
12.10	KZPRERC279747 - ULUNDI TO WELA (LOCAL) FROM ULUNDI-PLAZA TAXI RANK TURN RIGHT TO JOIN PRINCESS MAGOOGO STREET AND TURN RIGHT TO JOIN KING DINIZULU AND TURN RIGHT WITH P702 AND TURN RIGHT TO WELA RESERVE LOADING AND OFF LOADING ALONG THE ROAD, PASS WELA PRIMARY SCHOOL AND TURN BACK WITH SAME ROUTE TO ULUNDI-PLAZA TAXI RANK.			
12.11	KZPRERC2797520 - ULUNDI TO ZONDELA (LOCAL) FROM ULUNDI – PLAZA TAXI RANK TURN LEFT TO JOIN PRINCESS MA JOIN KING MPANDE STREET, PASS KING MAGEBA PUBLIC SCHOOL A			
12.12	KZPRERC2797569 - ULUNDI TO THOKOZA (LOCAL) FROM ULUNDI – PLAZA TAXI RANK TURN RIGHT TO JOIN PRINCESS N KING CETSHWAYO HIGHWAY\P700 TURN RIGHT TOWARDS THENGIS/ LOADING ALONG THE ROAD PROCEED TO THOKOZA RESERVE AND I	IAGOGO STRE	ET, AND TURN LEFT TO JOIN KING DINIZULU, TURN LEFT TO JOIN NRY SCHOOL AND PASS THOKOZA STORE LOADING AND OFF	
12.13	KZPRERC2797618 - ULUNDI TO EZIHLABENI (LOCAL) FROM ULUNDI-PLAZA TAXI RANK TURN RIGHT TO JOIN PRINCESS MA JOIN KING CETSHWAYO/P700 PASS ONDINI MUSEUM TURN LEFT TO I ULUNDI PLAZA TAXI RANK WITH SAME ROUTE.	GOGO STREE NDAYINI AND B	T AND TURN LEFT TO JOIN KING DINIZULU AND TURN LEFT TO ACK TO JOIN P700 TOWARDS EZIHLABENI RESERVE AND BACK TO	

		transport Department: Transport	GAZETTE LGKZNG35-2023-NOV REGION: ALL
	Stationer Static	Province of KwaZulu-Natal	REGION. ALL
12.14	FROM ULUNDI - NQUNQE PRIMAI THE ROAD AND TURN BACK TO F DINDI RESERVE LOADING ALONG LOADING AND O LOADING ALONG	RY SCHOOL, PASS MLABA TRIBAL AUTHO TURN BACK TO P700 TURN LEFT TO KWA 700, TURN LEFT TO NTABANKULU RESER WITH P700 LOADING AND OFF LOADING 7 6 THE ROAD AND TURN BACK TO P700 PR FF LOADING ALONG THE ROAD AND TURI	RINCESS MAGOGO AND TURN LEFT TO JOIN KING CETSHWAYO HIGHWAY \P700 PASS RITY SCHOOL, TURN LEFT TO NTILINGWE RESERVE LOADING AND OFF LOADING ALONG THUTHU, PROCEED TO NKONJANE LOADING AND OFF LOADING ALONG THE ROAD, AND VE LOADING AND OFF LOADING ALONG THE ROAD. TURN BACK TO P700 PROCEED TO ALONG THE ROAD, TURN RIGHT WITH D1702 TO NJOMELWANE RESERVE LOADING AND OFF OCEED AND PASS NHLUNGWANE HIGH SCHOOL TURN LEFT TO ZILULWANE RESERVE N BACK TO P700 TURN RIGHT WITH D1733 TO NQULWANE RESERVE LOADING AND OFF D AND TURN LEFT WITH HLUSHWANA PRIMARY SCHOOL TO BHEKIMBAZO RESERVE AND UTE.
12.15	FROM ULUNDI P LEFT TO KING C	6 - ULUNDI TO OKHUKHO (LOCAL) LAZA TAXI RANK TURN RIGHT TO JOIN PF ETSHWAYO\P700 PASS MGABABA RESER II PLAZA TAXI RANK USING THE SAME RO	RINCESS MAGOGO STREET, AND TURN LEFT TO JOIN KING DINIZULU HIGHWAY AND TURN VE LOADING AND OFF LOADING ALONG THE ROAD PROCEED TO OKHUKHO MINE AND TURN UTE.
12.16	FROM ULUNDI P TO DUMANENI R	ESERVE LOADING AND OFF LOADING ALC	RINCESS MAGOGO STREET AND TURN LEFT TO KING CETSHWAYO\P700 AND TURN RIGHT DNG THE ROAD PASS TSHENILOLWAZI SCHOOL PROCEED TO DUMANENI AND PASS OL AND TURN BACK TO ULUNDI-PLAZA TAXI RANK USING THE SAME ROUTE.
12.17	FROM ULUNDI-P KING CETSHWAY	YO AND TURN LEFT WITH D1700 PROCEE	SS MAGOGO STREET AND TURN LEFT TO KING DINIZULU HIGHWAY AND TURN LEFT TO D TO HLOPHEKHULU TURN RIGHT TO D1715 PASS KWAGIJIMA STORE AND TURN BACK AND K TO ULUNDI-PLAZA TAXI RANK USING THE SAME ROUTE.
12.18	FROM ULUNDI P HIGHWAY PROC LOADING AND O P52/R66 AND TU TO EZIMFABENI ROAD, PROCEEI LOADING ALONG THULASIZWE RE HOSPITAL AND	EED TO JOIN P522, PROCEED TO MADAKA FF LOADING ALONG THE ROAD, PROCE RN LEFT WITH P487 TO KWACEZA PROC RESERVE LOADING AND OFF LOADING AN 0 TO DAMBA RESERVE LOADING AND OFF 6 THE ROAD, PROCEED TO KWA BRUSH R SERVE LOADING AND OFF LOADING ALO	GHT TO JOIN PRINCESS MAGOGO STREET AND TURN RIGHT TO JOIN KING DINUZULU RESERVE LOADING AND OFF LOADING ALONG THE ROAD, PROCEED TO NDINDE RESERVE D TO MAME RESERVE, LOADING AND OFF LOADING ALONG THE ROAD PROCEED WITH SEED TO PHANGODE RESERVE LOADING AND OFF LOADIND ALONG THE ROAD, PROCEED LONG THE ROAD, PROCEED TO DLABANE RESERVE LOADING AND OFF LOADING AND OFF LOADING ALONG THE ROAD, PROCEED TO NHLONGA RESERVE LOADING AND OFF SERVE LOADING AND OFF LOADING ALONG THE ROAD, PROCEED NG THE ROAD, PROCEED TO MALONG ALE RESERVE LOADING AND OFF SERVE LOADING AND OFF LOADING ALONG THE ROAD, TURN WITH D1722 TO NG THE ROAD, PROCEED TO KWADUVELA RESERVE, AND TURN LEFT TO THULASIZWE ED TO MPHONGOZINI SCHOOL LOADING AND OFF LOADING ALONG THE ROAD AND BACK TO
12.19	FROM ULUNDI-T. LEFT TO JOIN P2 KWAMAHLEZA R TO JOIN P704,PI OGODWENI RES TURN BACK WIT	244 AND PROCEED PASS NKONJENI ARE/ ESERVE AND TURN RIGHT TO JOIN 2292,1 ROCEED AND PASS IDLEBE STORE AND T ERVE PROCEED TO D1718 AND TURN RI	L) NCESS MAGOGO STREET AND TURN RIGHT TO JOIN KING DINIZULU HIGHWAY AND TURN A, AND PROCEED TO MHLAHLANE RESERVE AND TURN RIGHT TO JOIN P704 PROCEED TO PROCEED TO GOQO RESERVE, PROCEED TO KWANGENETSHENI RESERVE AND TURN BACK URN RIGHT TO D1718, PASS IDLEBE SCHOOL AND TURN RIGHT WITH 2293 PROCEED TO GHT WITH P704 PASS MWELASE PRIMARY SCHOOL PROCEED TO MLOVU RESERVE AND ISITETEMU RESERVE LOADING AND OFF LOADING ALONG THE ROAD AND TURN BACK TO
12.20	FROM ULUNDI P TO P522 PASS N ROAD PROCEEL LOADING AND O	DINDE RESERVE PROCEED PASS KWAMA DPASS SONKESHANA PRIMARY SCHOOL FF LOADING ALONG THE ROAD PROCEEL	RINCESS MAGOGO STREET AND TURN RIGHT TO JOIN KING DINIZULU HIGHWAY PROCEED IME TURN LEFT WITH D1820 TO OSUTU RESERVE LOADING AND OFF LOADING ALONG THE LOADING AND OFF LOADING ALONG THE ROAD ,PROCEED AND PASS OSUTHU SCHOOL) AND PASS QUEEN KAMSWELI SCHOOL LOADING AND OFF LOADING ALONG THE ROAD F LOADING ALONG THE ROAD AND TURN BACK TO ULUNDI PLAZA TAXI RANK USING THE
12.21	FROM ULUNDI P TURN RIGHT TO LANDULWAZI PR	JOIN R34 LOADING AND OFF LOADING AL MARY SCHOOL AND PROCEED TO ESIGO MARY SCHOOL LOADING AND OFF LOAD	IN PRINCESS MAGOGO STREET AND TURN LEFT TO JOIN KING DINIZULU HIGHWAY AND ONG THE ROAD PROCEED AND PASS MAKHOSINI RESERVE AND TURN RIGHT TO DDIPHOLA RESERVE LOADING AND OFF LOADING ALONG THE ROAD, PROCEED AND PASS ING ALONG THE ROAD AND TURN BACK TO ULUNDI PLAZA TAXI RANK USING THE SAME
12.22	FROM ULUNDI P PROCEED TO UL PROCEED AND (STORE LOADING LOADING ALONG PENTECOSTAL (LUNDI 19 WITH P52 AND TURN RIGHT TO J CROSS MAPHOMA BRIDGE PASS MPOFAZ § AND OFF LOADING ALONG THE ROAD PI § THE ROAD AND TURN LEFT PASS MPUN CHURCH LOADING AND OFF LOADING ALC	IN PRINCESS MAGOGO STREET AND TURN LEFT TO JOIN KING DINIZULU HIGHWAY OIN R34, PROCEED TO EMAKHOSINI RESERVE LOADING AND OFF LOADING ALONG THE ANA CRÈCHE PROCEED TO P47 AND TURN RIGHT TO DENNY DALTON PASS MDUMEZWENI ROCEED AND TURN RIGHT WITH PASS BUHLEBELANGA SCHOOL LOADING AND OFF GAMHLOPHE POLICE STATION LOADING AND OFF LOADING ALONG THE ROAD PASS DNG THE ROAD PROCEED WITH D'3142 LOADING AND OFF LOADING ALONG THE ROAD AND VE AND TURN BACK TO ULUNDI-PLAZA TAXI RANK USING THE SAME ROUTE.
12.23	FROM ULUNDI – PROCEED TO UL OFF LOADING AI PROCEED TO P2	UNDI 19 WITH R 66 TO JOIN R34 PASS EM ONG THE ROAD PROCEED WITH P432 TO 250,LOADING AND OFF LOADING ALONG T	ANCE) OIN PRINCESS MAGOGO STREET AND TURN LEFT TO JOIN KING DINIZULU HIGHWAY, AND IAKHOSINI RESERVE AND TURN LEFT TO BABANANGO RESERVE WITH P432 LOADING AND BABANAGO PASS KONINGSDAL FARM PROCEED AND CROSS MPEMBENI BRIDGE HE ROAD TURN RIGHT TO JOIN P48 PROCEED TO BABANANGO LOADING AND OFF LOADING I TO BABANANGO TAXI RANK AND TURN BACK TO ULUNDI –PLAZA TAXI RANK USING THE
12.24	KZPRERC279815 FROM ULUNDI-P TO JOIN P522,PF LOADING ALONC LEFT TO KWA-CI LOADING AND O DAMBA RESERV PROCEED TO KW LOADING ALONC	COCEED TO MADAKA RESERVE LOADING 5 THE ROAD, PROCEED TO MAME RESERVE 22A PROCEED TO PHANGODE RESERVE I FF LOADING ALONG THE ROAD, PROCEE LOADING AND OFF LOADING ALONG TH VA-BRUSH RESERVE LOADING AND OFF I	INCESS MAGOGO STREET AND TURN RIGHT TO JOIN KING DINIZULU HIGHWAY PROCEED AND OFF LOADING ALONG THE ROAD, PROCEED TO NDINDE RESERVE LOADING AND OFF VE, LOADING AND OFF LOADING ALONG THE ROAD PROCEED WITH P522\ R66 AND TURN LOADING AND OFF LOADING ALONG THE ROAD, PROCEED TO EZIMFABENI RESERVE, D TO DLABANE RESERVE LOADING AND OFF LOADING ALONG THE ROAD, PROCEED TO IE ROAD, PROCEED TO NHLONGA RESERVE LOADING AND OFF LOADING ALONG THE ROAD, OFF ROAD, OFF LOADING AND OFF LOADING ALONG THE ROAD, PROCEED TO IE ROAD, PROCEED TO NHLONGA RESERVE LOADING AND OFF LOADING ALONG THE ROAD, OADING ALONG THE ROAD, TURN RIGHT TO JOIN R34, TURN RIGHT AND PROCEED TO
12.25	KZPRERC279825 FROM ULUNDI P	5 - ULUNDI TO DUMANENI (LOCAL) LAZA TAX RANK TURN RIGHT TO JOIN PR	INCESS MAGOGO STREET AND TURN LEFT TO JOIN KING DINUZULU AND TURN LEFT TO CEED TO DUMANENI RESERVE LOADING AND OFFLOADING AND BACK THROUGH THE SAME



GAZETTE

LGKZNG35-2023-NOV

REGION: ALL

 12.26
 KZPRERC2798304 - ULUNDI TO DUNDEE (LONG DISTANCE) FROM ULUNDI TAXI RANK TURN RIGHT TO JOIN PRINCESS MAGOGO AND TURN LEFT TO JOIN KING DINIZULU HIGHWAY JOIN R66, PROCEED TO ULUNDI19 AND TURN RIGHT TO JOIN R34 PROCEED AND TURN LEFT TO JOIN R33, TURN LEFT AND PROCEED WITH R33 TO DUNDEE AND TURN RIGHT TAXI RANK. OFFLOAD AND LOAD PASSENGERS BACK TO ULUNDI USING THE SAME ROUTE.

 12.27
 KZPRERC2798402 - ULUNDI TO LADYSMITH (LONG DISTANCE) FROM ULUNDI TAXI RANK TURN RIGHT TO JOIN PRINCESS MAGOGO STREET, TURN LEFT TO JOIN KING DINUZULU HIGHWAY, PROCEED TO ULUNDI 19 TURN RIGHT TO JOIN R34, PROCEED TO R30, PROCEED TO R02, PROCEED TO N11 BECOMING NEWCASTLE ROAD, PROCEED TO LADYSMITH TAXI RANK ON QUEEN STREET OFF LOADING AND LOADING AND BACK TO ULUNDI USING THE SAME ROUTE.

Ż		transport Department:		GAZETTE LGKZNG35-2023-NOV
5	ALL SUIT	Transport Province of KwaZulu-Natal		REGION: ALL
1)	Application Nur	nber: APP0164148	2)	Gazette Number: LGKZNG35-2023-NOV
3)	Applicant: SM N ID NO. 85070360		4)	Applicant Address: P O BOX 25 MAHLABATHINI
	Association: MA	AHLABATHINI-ULUNDI TRANS. ASSOCIATION		
5)	Existing Licenc ID NO. NOT APP	e Holder: NOT APPLICABLE PLICABLE	6)	3865 Existing Licence Holder Address: NOT APPLICABLE
7)		tion: ADD AUTHORISATIONS/ROUTES	8)	Operating Licence Number: LGKZN0803000918
9) 11)	Vehicle Type: M Region: ZULUL/		10)	1 X 15 (SEATED) + 0 (STANDING)
12.1	KZPRERC27970 FROM ULUNDI F GUMEDE STREE LOADING AND C	30 - ULUNDI TO MABEDLANA (LOCAL) 2LAZA TAXI RANK TURN RIGHT TO JOIN PRINCESS M 2T WHICH BECOMES UMKHULUTSHANE STREET AND	D TURN TO JOIN E RESERVOIR T	KING DINIZULU GO STRAIGHT AND TURN LEFT WITH INKOSI P734 ROAD TO NDLOVANE HIGH SCHOOL ROAD.GO STRAIGHT, ANKS TOWARDS MHLAHLANE RESERVE LOADING AND NG THE SAME ROUTE.
12.2	FROM ULUNDI F	G THE ROAD STRAIGHT AND PASS MAQHINGA HIGH	SCHOOL TURN	KING DINIZULU STRAIGHT TO MKHAZANE LOADING AND OFF- RIGHT TOWARDS GODLUMKHONTO PRIMARY SCHOOL AND TURN TURN BACK TO ULUNDI PLAZA TAXI RANK USING THE SAME
12.3	FROM ULUNDI F PASS UNIT C LC SECTION D AND)ADING AND OFF LOADING ALONG THE ROAD PASS,) TURN LEFT TO JOIN DR. DENNIS MADIDE STREET P N RIGHT TO JON F.T MDLALOSE STREET LOADING AI	PRINCE DABUL PROCEEDING TO	T AND TURN LEFT JOIN KING ZWELITHINI STREET PROCEED AND AMANZI SCHOOL TURN RIGHT TO JOIN KING SHAKA STREET TO D EMTHONJANENI STREET LOADING AND OFF LOADING ALONG G ALONG THE ROAD. TURN BACK TO ULUNDI PLAZA TAXI RANK
12.4	FROM ULUNDI F		OL TURN RIGHT	IRN RIGHT TO JOIN KING DINIZULU ROAD LOADING AND OFF TO JOIN P702 LOADING AND OFF LOADING ALONG THE ROAD K USING THE SAME ROUTE.
12.5	FROM ULUNDI F JOIN P244\MAYI PROCEED TO K LOADING ALON	WANE-MASHONA JUNCTION TURN RIGHT WITH D172 WAPHINDANGENE RESERVE LOADING AND OFF LOA	1 TO NKONJEN DING ALONG T	ET AND TURN RIGHT TO JOIN KING DINIZULU AND TURN LEFT TO HOSPITAL LOADING AND OFF LOADING ALONG THE ROAD HE ROAD, PROCEED TO KWANGILAZI STORE LOADING AND OFF (A AND TURN RIGHT WITH P244 BACK TO ULUNDI PLAZA TAXI
12.6	FROM ULUNDI F	PROCEED TO MHLAHLANE RESERVE LOADING AND	OFF LOADING	T AND TURN RIGHT TO JOIN KING DINIZULU STREET AND TURN ALONG THE ROAD,PASS THWASANE HIGH SCHOOL PROCEED TO BACK TO ULUNDI PLAZA TAXI RANK USING THE SAME ROUTES.
12.7	FROM ULUNDI F	28 - ULUNDI TO UNIT A (LOCAL) PLAZA TAXI RANK TURN RIGHT TO JOIN PRINCESS M AD TURN LEFT TO JOIN MFOLOZI STREET AND TURN		IRN LEFT TO JOIN KING DINIZULU STREET, TURN LEFT TO JOIN IDI PLAZA TAXI RANK USING THE SAME ROUTE.
12.8	FROM ULUNDI F RIGHT TO JOIN ROAD AND PRO ALONG THE RO LOMO RESERVE PROCEED WITH	P702 PROCEED AND PASS MASHONA, PASS ST FRAM CEED TO XOLO LOADING AND OFF LOADING ALONG AD AND TURI LEFT TO XASANA RESERVE LOADING E LOADING AND OFF LOADING ALONG THE ROAD, PF	NSIS, PASS KWA G THE ROAD PF AND OFF LOAD ROCEED TO ISIP DADING ALONG	T AND TURN RIGHT TO JOIN KING DINIZULU HIGHWAY AND TURN AVUTHELA RESERVE, LOADING AND OFF LOADING ALONG THE COCEED TO ISPHIVA RESERVELOMO LOADING AND OFF LOADING ING ALONG THE ROAD AND TURN BACK TO P702 PROCEED TO HIVA RESERVE LOADING AND OFF LOADING ALONG THE ROAD THE ROAD AND PASS MTHUNZIWOXOLO SCHOOL PROCEED JNDI PLAZA TAXI RANK USING THE SAME ROUTE.
12.9	FROM ULUNDI F RIGHT TO JOIN RESERVE LOAD	P702 AND PROCEED TO NTANDAKUWELA RESERVE	LOADING AND O D TO SANGOYA	T AND TURN RIGHT TO JOIN KING DINIZULU HIGHWAY, TURN DFF LOADING ALONG THE ROAD, PROCEED TO MANEKWANE NE RESERVE LOADING AND OFF LOADING AND OFF LOADING E ROUTE.
12.10	FROM ULUNDI-F WITH P702 AND			ET AND TURN RIGHT TO JOIN KING DINIZULU AND TURN RIGHT IG THE ROAD, PASS WELA PRIMARY SCHOOL AND TURN BACK
12.11	KZPRERC27975 FROM ULUNDI -	20 - ULUNDI TO ZONDELA (LOCAL)		JRN LEFT TO JOIN KING ZWELITHINI ROAD, AND TURN RIGHT TO LUNDI –PLAZA TAXI RANK WITH SAME ROUTE.
12.12	FROM ULUNDI - KING CETSHWA	69 - ULUNDI TO THOKOZA (LOCAL) PLAZA TAXI RANK TURN RIGHT TO JOIN PRINCESS YO HIGHWANPP700 TURN RIGHT TOWARDS THENGIS G THE ROAD PROCEED TO THOKOZA RESERVE AND	SANGAYE PRIMA	ET, AND TURN LEFT TO JOIN KING DINIZULU, TURN LEFT TO JOIN RRY SCHOOL AND PASS THOKOZA STORE LOADING AND OFF WITH SAME ROUTE TO ULUNDI-PLAZA TAXI RANK.
12.13	FROM ULUNDI-F TO JOIN P522, PI LOADING ALON LEFT TO KWA-C LOADING AND C DAMBA RESERV PROCEED TO K LOADING ALON	ROCEED TO MADAKA RESERVE LOADING AND OFF L G THE ROAD, PROCEED TO MAME RESERVE, LOADIN EZA PROCEED TO PHANGODE RESERVE LOADING A DFF LOADING ALONG THE ROAD, PROCEED TO DLAB VE LOADING AND OFF LOADING ALONG THE ROAD, P WA-BRUSH RESERVE LOADING AND OFF LOADING A	AGOGO STREE LOADING ALONG NG AND OFF LO. NND OFF LOADIN BANE RESERVE PROCEED TO NH LONG THE ROA PROCEED TO P	T AND TURN RIGHT TO JOIN KING DINIZULU HIGHWAY PROCEED 5 THE ROAD, PROCEED TO NDINDE RESERVE LOADING AND OFF ADING ALONG THE ROAD, PROCEED WITH P522\ R66 AND TURN 40 ALONG THE ROAD, PROCEED TO EZIMFABENI RESERVE, LOADING AND OFF LOADING ALONG THE ROAD, PROCEED TO 4LONGA RESERVE LOADING AND OFF LOADING ALONG THE ROAD D, TURN WITH D172 TO THULASIZWE RESERVE LOADING AND OFF 447 TURN RIGHT TO JOIN R34, TURN RIGHT AND PROCEED TO 4ME ROUTE.

		transport		GAZETTE LGKZNG35-2023-NOV
R		Transport Province of KwaZulu-Natal		REGION: ALL
12.14	FROM ULUNDI F			T TO JOIN KING DINUZULU AND TURN LEFT TO AND OFFLOADING AND BACK THROUGH THE SAME
12.15	FROM ULUNDI 1 ULUNDI 19 AND	04 - ULUNDI TO DUNDEE (LONG DISTAN) TAXI RANK TURN RIGHT TO JOIN PRINCE TURN RIGHT TO JOIN R34 PROCEED ANI FLOAD AND LOAD PASSENGERS BACK T	SS MAGOGO AND TURN LEFT TO JOIN KING D TURN LEFT TO JOIN R33, TURN LEFT AND	DINIZULU HIGHWAY JOIN R66, PROCEED TO PROCEED WITH R33 TO DUNDEE AND TURN RIGHT
12.16	FROM ULUNDI 1 19 TURN RIGHT	TO JOIN R34, PROCEED TO R33, PROCE	ANCE) ESS MAGOGO STREET, TURN LEFT TO JOII ED TO DUNDEE PROCEED TO R602, PROCE ET OFF LOADING AND LOADING AND BACK T	
12.17	FROM ULUNDI-1 LEFT TO JOIN P KWAMAHLEZA F TO JOIN P704,F OGODWENI RES TURN BACK WIT	244 AND PROCEED PASS NKONJENI AR RESERVE AND TURN RIGHT TO JOIN 229 ROCEED AND PASS IDLEBE STORE AND SERVE PROCEED TO D1718 AND TURN	RINCESS MAGOGO STREET AND TURN RIGH EA, AND PROCEED TO MHLAHLANE RESER 2,PROCEED TO GOQO RESERVE, PROCEED 9 TURN RIGHT TO D1718, PASS IDLEBE SCH RIGHT WITH P704 PASS MWELASE PRIMARY	IT TO JOIN KING DINIZULU HIGHWAY AND TURN VE AND TURN RIGHT TO JOIN P704 PROCEED TO TO KWANGENETSHENI RESERVE AND TURN BACK DOL AND TURN RIGHT WITH 2293 PROCEED TO Y SCHOOL PROCEED TO MLOVU RESERVE AND LOADING ALONG THE ROAD AND TURN BACK TO
12.18	FROM ULUNDI F TO P522 PASS N ROAD PROCEE LOADING AND O	NDINDE RESERVE PROCEED PASS KWAI D PASS SONKESHANA PRIMARY SCHOO DFF LOADING ALONG THE ROAD PROCE	MAME TURN LEFT WITH D1820 TO OSUTU R DL LOADING AND OFF LOADING ALONG THE ED AND PASS QUEEN KAMSWELI SCHOOL L	SHT TO JOIN KING DINIZULU HIGHWAY PROCEED ESERVE LOADING AND OFF LOADING ALONG THE ROAD ,PROCEED AND PASS OSUTHU SCHOOL OADING AND OFF LOADING ALONG THE ROAD BACK TO ULUNDI PLAZA TAXI RANK USING THE
12.19	FROM ULUNDI F TURN RIGHT TO LANDULWAZI PI) JOIN R34 LOADING AND OFF LOADING . RIMARY SCHOOL AND PROCEED TO ESI RIMARY SCHOOL LOADING AND OFF LO/	OIN PRINCESS MAGOGO STREET AND TURI ALONG THE ROAD PROCEED AND PASS MAI GODIPHOLA RESERVE LOADING AND OFF LO	N LEFT TO JOIN KING DINIZULU HIGHWAY AND KHOSINI RESERVE AND TURN RIGHT TO OADING ALONG THE ROAD, PROCEED AND PASS 'O ULUNDI PLAZA TAXI RANK USING THE SAME
12.20	FROM ULUNDI F PROCEED TO U PROCEED AND STORE LOADING LOADING ALON PENTECOSTAL	LUNDI 19 WITH P52 AND TURN RIGHT TC CROSS MAPHOMA BRIDGE PASS MPOF/ G AND OFF LOADING ALONG THE ROAD G THE ROAD AND TURN LEFT PASS MPL CHURCH LOADING AND OFF LOADING A	OIN PRINCESS MAGOGO STREET AND TURI) JOIN R34, PROCEED TO EMAKHOSINI RESE AZANA CRECHE PROCEED TO P47 AND TURI PROCEED AND TURN RIGHT WITH PASS BU INGAMHLOPHE POLICE STATION LOADING A	ERVE LOADING AND OFF LOADING ALONG THE N RIGHT TO DENNY DALTON PASS MDUMEZWENI HLEBELANGA SCHOOL LOADING AND OFF NND OFF LOADING ALONG THE ROAD PASS NDING AND OFF LOADING ALONG THE ROAD AND
12.21	FROM ULUNDI - PROCEED TO U OFF LOADING A PROCEED TO P	LUNDI 19 WITH R 66 TO JOIN R34 PASS E LONG THE ROAD PROCEED WITH P432 250,LOADING AND OFF LOADING ALONG	DION PRINCESS MAGOGO STREET AND TU MAKHOSINI RESERVE AND TURN LEFT TO I TO BABANAGO PASS KONINGSDAL FARM PI THE ROAD TURN RIGHT TO JOIN P48 PROC	RN LEFT TO JOIN KING DINIZULU HIGHWAY, AND BABANANGO RESERVE WITH P432 LOADING AND ROCEED AND CROSS MPEMBENI BRIDGE EED TO BABANANGO LOADING AND OFF LOADING BACK TO ULUNDIPLAZA TAXI RANK USING THE
12.22	FROM ULUNDI-F			ET TO JOIN KING DINIZULU AND TURN LEFT TO 700 TOWARDS EZIHLABENI RESERVE AND BACK TO
12.23	FROM ULUNDI - NQUNQE PRIMA THE ROAD AND TURN BACK TO DINDI RESERVE LOADING ALON LOADING AND C LOADING ALON	NY SCHOOL, PASS MLABA TRIBAL AUTH TURN BACK TO P700 TURN LEFT TO KW P700, TURN LEFT TO NTABANKULU RESI WITH P700 LOADING AND OFF LOADING G THE ROAD AND TURN BACK TO P700 F OFF LOADING ALONG THE ROAD AND TU	HORITY SCHOOL, TURN LEFT TO NTILINGWE ATHUTHU, PROCEED TO NKONJANE LOADIN ERVE LOADING AND OFF LOADING ALONG T B ALONG THE ROAD, TURN RIGHT WITH D177 ROCEED AND PASS NHLUNGWANE HIGH SC RN BACK TO P700 TURN RIGHT WITH D1733 ED AND TURN LEFT WITH HLUSHWANA PRII	DIN KING CETSHWAYO HIGHWAY \P700 PASS RESERVE LOADING AND OFF LOADING ALONG NG AND OFF LOADING ALONG THE ROAD, AND HE ROAD. TURN BACK TO P700 PROCEED TO 20 TO NJOMELWANE RESERVE LOADING AND OFF CHOOL TURN LEFT TO ZILULWANE RESERVE TO NQULWANE RESERVE LOADING AND OFF MARY SCHOOL TO BHEKIMBAZO RESERVE AND
12.24	FROM ULUNDI F	16 - ULUNDI TO OKHUKHO (LOCAL) PLAZA TAXI RANK TURN RIGHT TO JOIN I XETSHWAYO\P700 PASS MGABABA RESE DI PLAZA TAXI RANK USING THE SAME R	RVE LOADING AND OFF LOADING ALONG TH	FT TO JOIN KING DINIZULU HIGHWAY AND TURN HE ROAD PROCEED TO OKHUKHO MINE AND TURN
12.25	FROM ULUNDI F	RESERVE LOADING AND OFF LOADING A	PRINCESS MAGOGO STREET AND TURN LEF LONG THE ROAD PASS TSHENILOLWAZI SC IOOL AND TURN BACK TO ULUNDI-PLAZA TA	
12.26	FROM ULUNDI-F	YO AND TURN LEFT WITH D1700 PROCE		KING DINIZULU HIGHWAY AND TURN LEFT TO 15 PASS KWAGIJIMA STORE AND TURN BACK AND E SAME ROUTE.



GAZETTE

LGKZNG35-2023-NOV

REGION: ALL

KZPRERC2797863 - ULUNDI TO KWACEZA (LOCAL)
FROM ULUNDI PLAZA TAXI RANK ASSOCIATION TURN RIGHT TO JOIN PRINCESS MAGOGO STREET AND TURN RIGHT TO JOIN KING DINUZULU
HIGHWAY PROCEED TO JOIN P522, PROCEED TO MADAKA RESERVE LOADING AND OFF LOADING ALONG THE ROAD, PROCEED TO NDINDE RESERVE
LOADING AND OFF LOADING ALONG THE ROAD, PROCEED WITH
P52/R66 AND TURN LEFT WITH P487 TO KWACEZA PROCEED TO PHANGODE RESERVE LOADING AND OFF LOADING ALONG THE ROAD, PROCEED WITH
P52/R66 AND TURN LEFT WITH P487 TO KWACEZA PROCEED TO PHANGODE RESERVE LOADING AND OFF LOADING ALONG THE ROAD, PROCEED TO
TO EZIMFABENI RESERVE LOADING AND OFF LOADING ALONG THE ROAD, PROCEED TO DLABANE RESERVE LOADING AND OFF LOADING ALONG THE
ROAD, PROCEED TO DAMBA RESERVE LOADING AND OFF LOADING ALONG THE ROAD, PROCEED TO NHLONGA RESERVE LOADING AND OFF LOADING ALONG THE
ROAD, PROCEED TO DAMBA RESERVE LOADING AND OFF LOADING ALONG THE ROAD, PROCEED TO NHLONGA RESERVE LOADING AND OFF LOADING ALONG THE
ROAD, PROCEED TO DAMBA RESERVE LOADING AND OFF LOADING ALONG THE ROAD, PROCEED TO THLOAGING ALONG THE ROAD, PROCEED TO THUANG ALONG THE ROAD, PROCEED TO THULASIZWE
LOADING ALONG THE ROAD, PROCEED TO WAB BRUSH RESERVE LOADING AND OFF LOADING ALONG THE ROAD, TURN WITH D1722 TO
THULASIZWE RESERVE LOADING AND OFF LOADING THE ROAD, PROCEED TO KWADUVELA RESERVE, AND TURN LEFT TO THULASIZWE
HOSPITAL AND TURN BACK TO CEZA HOSPITAL, PROCEED TO MPHONG PROCEED TO KWADUVELA RESERVE, AND TURN LEFT TO THULASIZWE
HOSPITAL ANK USING THE SAME ROUTE.

		transport		GAZETTE
9		Department:		LGKZNG35-2023-NOV
4	Allenauge State	Transport Province of KwaZulu-Natal		REGION: ALL
1)	Application Nur	nber: APP0163922	2)	Gazette Number: LGKZNG35-2023-NOV
3)	Applicant: DN M ID NO. 63100959 Association: MA		4)	Applicant Address: PO BOX 111 MAHLABATHINI`
5)	Existing Licenc ID NO. NOT APP	B Holder: NOT APPLICABLE	6)	3865 Existing Licence Holder Address: NOT APPLICABLE
7)	Type of applicat	ion: ADD AUTHORISATIONS/ROUTES	8)	Operating Licence Number: LGKZN0803001573
9)	Vehicle Type: M		10)	1 X 15 (SEATED) + 0 (STANDING)
11) 12.1	Region: ZULUL/	AND 30 - ULUNDI TO MABEDLANA (LOCAL)		
12.1	FROM ULUNDI F GUMEDE STREE LOADING AND C	LAZA TAXI RANK TURN RIGHT TO JOIN PRINCESS M T WHICH BECOMES UMKHULUTSHANE STREET AN	D TURN TO JOIN IE RESERVOIR T	KING DINIZULU GO STRAIGHT AND TURN LEFT WITH INKOSI P734 ROAD TO NDLOVANE HIGH SCHOOL ROAD.GO STRAIGHT, ANKS TOWARDS MHLAHLANE RESERVE LOADING AND NG THE SAME ROUTE.
12.2	FROM ULUNDI F	G THE ROAD STRAIGHT AND PASS MAQHINGA HIGH	SCHOOL TURN	KING DINIZULU STRAIGHT TO MKHAZANE LOADING AND OFF- RIGHT TOWARDS GODLUMKHONTO PRIMARY SCHOOL AND TURN FURN BACK TO ULUNDI PLAZA TAXI RANK USING THE SAME
12.3	FROM ULUNDI F PASS UNIT C LC SECTION D AND	ADING AND OFF LOADING ALONG THE ROAD PASS TURN LEFT TO JOIN DR. DENNIS MADIDE STREET I N RIGHT TO JON F.T MDLALOSE STREET LOADING A	, PRINCE DABUL PROCEEDING TO	T AND TURN LEFT JOIN KING ZWELITHINI STREET PROCEED AND AMANZI SCHOOL TURN RIGHT TO JOIN KING SHAKA STREET TO EMTHONJANENI STREET LOADING AND OFF LOADING ALONG G ALONG THE ROAD. TURN BACK TO ULUNDI PLAZA TAXI RANK
12.4	FROM ULUNDI F		OL TURN RIGHT	IRN RIGHT TO JOIN KING DINIZULU ROAD LOADING AND OFF TO JOIN P702 LOADING AND OFF LOADING ALONG THE ROAD & USING THE SAME ROUTE.
12.5	FROM ULUNDI F JOIN P244\MAYI PROCEED TO K LOADING ALON	WANE-MASHONA JUNCTION TURN RIGHT WITH D17 WAPHINDANGENE RESERVE LOADING AND OFF LOA	21 TO NKONJENI ADING ALONG TH	ET AND TURN RIGHT TO JOIN KING DINIZULU AND TURN LEFT TO HOSPITAL LOADING AND OFF LOADING ALONG THE ROAD HE ROAD, PROCEED TO KWANGILAZI STORE LOADING AND OFF A AND TURN RIGHT WITH P244 BACK TO ULUNDI PLAZA TAXI
12.6	FROM ULUNDI F	PROCEED TO MHLAHLANE RESERVE LOADING AN	D OFF LOADING	T AND TURN RIGHT TO JOIN KING DINIZULU STREET AND TURN ALONG THE ROAD,PASS THWASANE HIGH SCHOOL PROCEED TO BACK TO ULUNDI PLAZA TAXI RANK USING THE SAME ROUTES.
12.7	FROM ULUNDI F RIGHT TO JOIN ROAD AND PRO ALONG THE RO LOMO RESERVE PROCEED WITH	P702 PROCEED AND PASS MASHONA, PASS ST FRA CEED TO XOLO LOADING AND OFF LOADING ALON AD AND TURN LEFT TO XASANA RESERVE LOADING & LOADING AND OFF LOADING ALONG THE ROAD. P	NSIS, PASS KWA G THE ROAD PR AND OFF LOAD ROCEED TO ISIP OADING ALONG	T AND TURN RIGHT TO JOIN KING DINIZULU HIGHWAY AND TURN NUTHELA RESERVE, LOADING AND OFF LOADING ALONG THE COCEED TO ISPHIVA RESERVELOMO LOADING AND OFF LOADING ING ALONG THE ROAD AND TURN BACK TO P702 PROCEED TO HIVA RESERVE LOADING AND OFF LOADING ALONG THE ROAD THE ROAD AND PASS MTHUNZIWOXOLO SCHOOL PROCEED INDI PLAZA TAXI RANK USING THE SAME ROUTE.
12.8	FROM ULUNDI F RIGHT TO JOIN RESERVE LOAD	P702 AND PROCEED TO NTANDAKUWELA RESERVE	LOADING AND C	T AND TURN RIGHT TO JOIN KING DINIZULU HIGHWAY, TURN DFF LOADING ALONG THE ROAD, PROCEED TO MANEKWANE NE RESERVE LOADING AND OFF LOADING AND OFF LOADING E ROUTE.
12.9	FROM ULUNDI-F WITH P702 AND			ET AND TURN RIGHT TO JOIN KING DINIZULU AND TURN RIGHT IG THE ROAD, PASS WELA PRIMARY SCHOOL AND TURN BACK
12.10	FROM ULUNDI -	20 - ULUNDI TO ZONDELA (LOCAL) PLAZA TAXI RANK TURN LEFT TO JOIN PRINCESS I NDE STREET, PASS KING MAGEBA PUBLIC SCHOOL		JRN LEFT TO JOIN KING ZWELITHINI ROAD, AND TURN RIGHT TO LUNDI –PLAZA TAXI RANK WITH SAME ROUTE.
12.11	FROM ULUNDI - KING CETSHWA		SANGAYE PRIMA	ET, AND TURN LEFT TO JOIN KING DINIZULU, TURN LEFT TO JOIN RY SCHOOL AND PASS THOKOZA STORE LOADING AND OFF WITH SAME ROUTE TO ULUNDI-PLAZA TAXI RANK.
12.12	FROM ULUNDI-F			T AND TURN LEFT TO JOIN KING DINIZULU AND TURN LEFT TO IACK TO JOIN P700 TOWARDS EZIHLABENI RESERVE AND BACK TO
12.13	FROM ULUNDI - NQUNQE PRIMA THE ROAD AND TURN BACK TO DINDI RESERVE LOADING ALON LOADING AND C LOADING ALON	RY SCHOOL, PASS MLABA TRIBAL AUTHORITY SCH TURN BACK TO P700 TURN LEFT TO KWATHUTHU, I P700, TURN LEFT TO NTABANKULU RESERVE LOADI WITH P700 LOADING AND OFF LOADING ALONG TH 3 THE ROAD AND TURN BACK TO P700 PROCEED AI IFF LOADING ALONG THE ROAD AND TURN BACK TO	IOOL, TURN LEFT PROCEED TO NK ING AND OFF LO IE ROAD ,TURN F ND PASS NHLUN O P700 TURN RIG	URN LEFT TO JOIN KING CETSHWAYO HIGHWAY \P700 PASS TO NTILINGWE RESERVE LOADING AND OFF LOADING ALONG ONJANE LOADING AND OFF LOADING ALONG THE ROAD ,AND ADING ALONG THE ROAD. TURN BACK TO P700 PROCEED TO (SIGHT WITH D1702 TO NJOMELWANE RESERVE LOADING AND OFF GWANE HIGH SCHOOL TURN LEFT TO ZILULWANE RESERVE SHT WITH D1733 TO NQULWANE RESERVE LOADING AND OFF LUSHWANA PRIMARY SCHOOL TO BHEKIMBAZO RESERVE AND

		transport	GAZETTE
Sh		Department:	LGKZNG35-2023-NOV
4		Transport Province of KwaZulu-Natal	REGION: ALL
2.14	FROM ULUNDI F		OGO STREET, AND TURN LEFT TO JOIN KING DINIZULU HIGHWAY AND TURN AND OFF LOADING ALONG THE ROAD PROCEED TO OKHUKHO MINE AND TURN
2.15	FROM ULUNDI F	RESERVE LOADING AND OFF LOADING ALONG THE ROA	OGO STREET AND TURN LEFT TO KING CETSHWAYO\P700 AND TURN RIGHT D PASS TSHENILOLWAZI SCHOOL PROCEED TO DUMANENI AND PASS I BACK TO ULUNDI-PLAZA TAXI RANK USING THE SAME ROUTE.
2.16	FROM ULUNDI-F		STREET AND TURN LEFT TO KING DINIZULU HIGHWAY AND TURN LEFT TO KHULU TURN RIGHT TO D1715 PASS KWAGLIMA STORE AND TURN BACK AND PLAZA TAXI RANK USING THE SAME ROUTE.
12.17	FROM ULUNDI F HIGHWAY PROC LOADING AND C P52/R66 AND TU TO EZIMFABENI ROAD, PROCEE LOADING ALON THULASIZWE RI HOSPITAL AND	SEED TO JOIN P522, PROCEED TO MADAKA RESERVE LC OFF LOADING ALONG THE ROAD, PROCEED TO MAME R IRN LEFT WITH P487 TO KWACEZA PROCEED TO PHA RESERVE LOADING AND OFF LOADING ALONG THE RC D TO DAMBA RESERVE LOADING AND OFF LOADING AL G THE ROAD, PROCEED TO KWA BRUSH RESERVE LOAD ISERVE LOADING AND OFF LOADING ALONG THE ROAD SERVE LOADING AND OFF LOADING ALONG THE ROAD	PRINCESS MAGOGO STREET AND TURN RIGHT TO JOIN KING DINUZULU DADING AND OFF LOADING ALONG THE ROAD, PROCEED TO NDINDE RESERVE ESERVE, LOADING AND OFF LOADING ALONG THE ROAD PROCEED WITH NGODE RESERVE LOADING AND OFF LOADING AND OFF LOADING AND NOFF LOADING AND NOFF LOADING AND OFF LOADING AND OFF JOND, PROCEED TO LABANE RESERVE LOADING AND OFF LOADING ALONG THE ONG THE ROAD, PROCEED TO NHLONGA RESERVE LOADING AND OFF JONG AND OFF LOADING ALONG THE ROAD, TURN WITH D1722 TO D, PROCEED TO KWADUVELA RESERVE, AND TURN LEFT TO THULASIZWE NGOZINI SCHOOL LOADING AND OFF LOADING ALONG THE ROAD AND BACK TO
12.18	FROM ULUNDI-1 LEFT TO JOIN P KWAMAHLEZA F TO JOIN P704,F OGODWENI RES TURN BACK WIT	244 AND PROCEED PASS NKONJENI AREA, AND PROCI RESERVE AND TURN RIGHT TO JOIN 2292,PROCEED TO ROCEED AND PASS IDLEBE STORE AND TURN RIGHT SERVE PROCEED TO D1718 AND TURN RIGHT WITH P7	GO STREET AND TURN RIGHT TO JOIN KING DINIZULU HIGHWAY AND TURN EED TO MHLAHLANE RESERVE AND TURN RIGHT TO JOIN P704 PROCEED TO GOQO RESERVE, PROCEED TO KWANGENETSHENI RESERVE AND TURN BACK O D1718, PASS IDLEBE SCHOOL AND TURN RIGHT WITH 2293 PROCEED TO 04 PASS MWELASE PRIMARY SCHOOL PROCEED TO MLOVU RESERVE AND ESERVE LOADING AND OFF LOADING ALONG THE ROAD AND TURN BACK TO
12.19	FROM ULUNDI F TO P522 PASS N ROAD PROCEE LOADING AND C	IDINDE RESERVE PROCEED PASS KWAMAME TURN LE D PASS SONKESHANA PRIMARY SCHOOL LOADING AN DFF LOADING ALONG THE ROAD PROCEED AND PASS (OGO STREET AND TURN RIGHT TO JOIN KING DINIZULU HIGHWAY PROCEED FT WITH D1820 TO OSUTU RESERVE LOADING AND OFF LOADING ALONG THE O OFF LOADING ALONG THE ROAD, PROCEED AND PASS OSUTHU SCHOOL JUEEN KAMSWELI SCHOOL LOADING AND OFF LOADING ALONG THE ROAD ONG THE ROAD AND TURN BACK TO ULUNDI PLAZA TAXI RANK USING THE
12.20	FROM ULUNDI F TURN RIGHT TO LANDULWAZI PI) JOIN R34 LOADING AND OFF LOADING ALONG THE RO RIMARY SCHOOL AND PROCEED TO ESIGODIPHOLA RE RIMARY SCHOOL LOADING AND OFF LOADING ALONG T	MAGOGO STREET AND TURN LEFT TO JOIN KING DINIZULU HIGHWAY AND AD PROCEED AND PASS MAKHOSINI RESERVE AND TURN RIGHT TO SERVE LOADING AND OFF LOADING ALONG THE ROAD, PROCEED AND PASS HE ROAD AND TURN BACK TO ULUNDI PLAZA TAXI RANK USING THE SAME
12.21	FROM ULUNDI F PROCEED TO U PROCEED AND STORE LOADING LOADING ALON PENTECOSTAL	LUNDI 19 WITH P52 AND TURN RIGHT TO JOIN R34, PRC CROSS MAPHOMA BRIDGE PASS MPOFAZANA CRÉCHE 3 AND OFF LOADING ALONG THE ROAD PROCEED AND 3 THE ROAD AND TURN LEFT PASS MPUNGAMHLOPHE CHURCH LOADING AND OFF LOADING ALONG THE ROA	MAGOGO STREET AND TURN LEFT TO JOIN KING DINIZULU HIGHWAY CEED TO EMAKHOSINI RESERVE LOADING AND OFF LOADING ALONG THE PROCEED TO PA7 AND TURN RIGHT TO DENNY DALTON PASS MDUMEZWENI TURN RIGHT WITH PASS BUHLEBELANGA SCHOOL LOADING AND OFF POLICE STATION LOADING AND OFF LOADING ALONG THE ROAD PASS D PROCEED WITH D 3142 LOADING AND OFF LOADING ALONG THE ROAD AND I BACK TO ULINDI-PLAZA TAXI RANK USING THE SAME ROUTE.
12.22	FROM ULUNDI - PROCEED TO U OFF LOADING A PROCEED TO P	LUNDI 19 WITH R 66 TO JOIN R34 PASS EMAKHOSINI RE LONG THE ROAD PROCEED WITH P432 TO BABANAGO 250,LOADING AND OFF LOADING ALONG THE ROAD TUI	S MAGOGO STREET AND TURN LEFT TO JOIN KING DINIZULU HIGHWAY, AND SERVE AND TURN LEFT TO BABANANGO RESERVE WITH P432 LOADING AND PASS KONINGSDAL FARM PROCEED AND CROSS MPEMBENI BRIDGE RN RIGHT TO JOIN P48 PROCEED TO BABANANGO LOADING AND OFF LOADING IGO TAXI RANK AND TURN BACK TO ULUNDI –PLAZA TAXI RANK USING THE
12.23	FROM ULUNDI-F TO JOIN P522,PI LOADING ALON- LEFT TO KWA-C LOADING AND C DAMBA RESERV PROCEED TO K LOADING ALON	ROCEED TO MADAKA RESERVE LOADING AND OFF LOA S THE ROAD, PROCEED TO MAME RESERVE, LOADING EZA PROCEED TO PHANGODE RESERVE LOADING AND VFF LOADING ALONG THE ROAD, PROCEED TO DLABAN (WE LOADING AND OFF LOADING ALONG THE ROAD, PRO WA-BRUSH RESERVE LOADING AND OFF LOADING ALO	OGO STREET AND TURN RIGHT TO JOIN KING DINIZULU HIGHWAY PROCEED DING ALONG THE ROAD, PROCEED TO NDINDE RESERVE LOADING AND OFF AND OFF LOADING ALONG THE ROAD PROCEED WITH P522N R66 AND TURN 0 OFF LOADING ALONG THE ROAD, PROCEED TO EZIMFABENI RESERVE, E RESERVE LOADING AND OFF LOADING ALONG THE ROAD, PROCEED TO DICEED TO NHLONGA RESERVE LOADING AND OFF LOADING ALONG THE ROAD, NG THE ROAD, TURN WITH D172 TO THULASIZWE RESERVE LOADING AND OFF DCEED TO P487 TURN RIGHT TO JOIN R34, TURN RIGHT AND PROCEED TO
12.24	FROM ULUNDI F		DGO STREET AND TURN LEFT TO JOIN KING DINUZULU AND TURN LEFT TO MANENI RESERVE LOADING AND OFFLOADING AND BACK THROUGH THE SAME
12.25	FROM ULUNDI 1 ULUNDI 19 AND		ND TURN LEFT TO JOIN KING DINIZULU HIGHWAY JOIN R66, PROCEED TO D JOIN R33, TURN LEFT AND PROCEED WITH R33 TO DUNDEE AND TURN RIGHT G THE SAME ROUTE.
2.26	FROM ULUNDI 1 19 TURN RIGHT		STREET, TURN LEFT TO JOIN KING DINUZULU HIGHWAY, PROCEED TO ULUNDI 2 PROCEED TO R602, PROCEED TO N11 BECOMING NEWCASTLE ROAD, 3 AND LOADING AND BACK TO ULUNDI USING THE SAME ROUTE.



transport Department: Transport Province of KwaZulu-Natal

GAZETTE LGKZNG35-2023-NOV REGION: ALL

1		transport		GAZETTE
2	Allowing and	Transport Province of KwaZulu-Natal		LGKZNG35-2023-NOV REGION: ALL
1)	Application Num	ber: APP0163204	2)	Gazette Number: LGKZNG35-2023-NOV
3)	Applicant: FJ ME ID NO. 63020555	BATHA	4)	Applicant Address: P O BOX 249 ULUNDI 3838
5)	Existing Licence ID NO. NOT APP	Holder: NOT APPLICABLE LICABLE	6)	Existing Licence Holder Address: NOT APPLICABLE
7)	Type of applicat	ion: ADD AUTHORISATIONS/ROUTES	8)	Operating Licence Number: LGKZN0803000749
9)	Vehicle Type: M		10)	1 X 15 (SEATED) + 0 (STANDING)
11) 12.1	Region: ZULULA	0 - ULUNDI TO MABEDLANA (LOCAL)		
	FROM ULUNDI P GUMEDE STREE LOADING AND O	LAZA TAXI RANK TURN RIGHT TO JÓIN PRINCESS MAGO	RN TO JOIN	SKING DINIZULU GO STRAIGHT AND TURN LEFT WITH INKOSI 19734 ROAD TO NDLOVANE HIGH SCHOOL ROAD.GO STRAIGHT, ANKS TOWARDS MHLAHLANE RESERVE LOADING AND ING THE SAME ROUTE.
12.2	FROM ULUNDI P PASS UNIT C LO SECTION D AND	ADING AND OFF LOADING ALONG THE ROAD PASS, PRIN TURN LEFT TO JOIN DR. DENNIS MADIDE STREET PROC I RIGHT TO JON F.T MDLALOSE STREET LOADING AND C	NCE DABUL	ET AND TURN LEFT JOIN KING ZWELITHINI STREET PROCEED AND AMANZI SCHOOL TURN RIGHT TO JOIN KING SHAKA STREET TO D ENTHONJANENI STREET LOADING AND OFF LOADING ALONG IG ALONG THE ROAD. TURN BACK TO ULUNDI PLAZA TAXI RANK
12.3	FROM ULUNDI P	8 - ULUNDI TO UNIT A (LOCAL) LAZA TAXI RANK TURN RIGHT TO JOIN PRINCESS MAGO ID TURN LEFT TO JOIN MFOLOZI STREET AND TURN BA(JRN LEFT TO JOIN KING DINIZULU STREET, TURN LEFT TO JOIN NDI PLAZA TAXI RANK USING THE SAME ROUTE.
12.4	FROM ULUNDI P LOADING ALONO	G THE ROAD STRAIGHT AND PASS MAQHINGA HIGH SCH	IOOL TURN	KING DINIZULU STRAIGHT TO MKHAZANE LOADING AND OFF- RIGHT TOWARDS GODLUMKHONTO PRIMARY SCHOOL AND TURN TURN BACK TO ULUNDI PLAZA TAXI RANK USING THE SAME
12.5	FROM ULUNDI P LOADING ALONO		JRN RIGHT	JRN RIGHT TO JOIN KING DINIZULU ROAD LOADING AND OFF TO JOIN P702 LOADING AND OFF LOADING ALONG THE ROAD K USING THE SAME ROUTE.
12.6	FROM ULUNDI P JOIN P244\MAYI\ PROCEED TO K\	VANE-MASHONA JUNCTION TURN RIGHT WITH D1721 TC VAPHINDANGENE RESERVE LOADING AND OFF LOADING 3 THE ROAD, PROCEED WITH D1717 TO VEZUNYAWO AN	O NKONJEN G ALONG TI	ET AND TURN RIGHT TO JOIN KING DINIZULU AND TURN LEFT TO I HOSPITAL LOADING AND OFF LOADING ALONG THE ROAD HE ROAD, PROCEED TO KWANGILAZI STORE LOADING AND OFF (A AND TURN RIGHT WITH P244 BACK TO ULUNDI PLAZA TAXI
12.7	FROM ULUNDI P LEFT WITH P244	PROCEED TO MHLAHLANE RESERVE LOADING AND OFF	F LOADING	T AND TURN RIGHT TO JOIN KING DINIZULU STREET AND TURN ALONG THE ROAD, PASS THWASANE HIGH SCHOOL PROCEED TO BACK TO ULUNDI PLAZA TAXI RANK USING THE SAME ROUTES.
12.8	FROM ULUNDI P RIGHT TO JOIN F ROAD AND PROU ALONG THE ROA LOMO RESERVE PROCEED WITH	702 PROCEED AND PASS MASHONA, PASS ST FRANSIS SEED TO XOLO LOADING AND OFF LOADING ALONG THI JO AND TURN LEFT TO XASANA RESERVE LOADING AND LOADING AND OFF LOADING ALONG THE ROAD ,PROCE	6, Pass KWA E Road Pr OFF Load EED To Isip Ing Along	T AND TURN RIGHT TO JOIN KING DINIZULU HIGHWAY AND TURN AVUTHELA RESERVE, LOADING AND OFF LOADING ALONG THE ROCEED TO ISPHIVA RESERVELOMO LOADING AND OFF LOADING ING ALONG THE ROAD.AND TURN BACK TO P702 PROCEED TO HIVA RESERVE LOADING AND OFF LOADING ALONG THE ROAD THE ROAD AND PASS MTHUNZWOXOLO SCHOOL PROCEED JNDI PLAZA TAXI RANK USING THE SAME ROUTE.
12.9	FROM ULUNDI P RIGHT TO JOIN F RESERVE LOAD	702 AND PROCEED TO NTANDAKUWELA RESERVE LOA	DING AND (SANGOYA	T AND TURN RIGHT TO JOIN KING DINIZULU HIGHWAY, TURN DFF LOADING ALONG THE ROAD, PROCEED TO MANEKWANE NE RESERVE LOADING AND OFF LOADING AND OFF LOADING IE ROUTE.
12.10	FROM ULUNDI-P WITH P702 AND WITH SAME ROU	TURN RIGHT TO WELA RESERVE LOADING AND OFF LOA ITE TO ULUNDI-PLAZA TAXI RANK.		ET AND TURN RIGHT TO JOIN KING DINIZULU AND TURN RIGHT NG THE ROAD, PASS WELA PRIMARY SCHOOL AND TURN BACK
12.11	FROM ULUNDI -	10 - ULUNDI TO ZONDELA (LOCAL) PLAZA TAXI RANK TURN LEFT TO JOIN PRINCESS MAGC IDE STREET, PASS KING MAGEBA PUBLIC SCHOOL AND	DGO AND TU BACK TO U	JRN LEFT TO JOIN KING ZWELITHINI ROAD, AND TURN RIGHT TO ILUNDI –PLAZA TAXI RANK WITH SAME ROUTE.
12.12	FROM ULUNDI – KING CETSHWA		GAYE PRIMA	ET, AND TURN LEFT TO JOIN KING DINIZULU, TURN LEFT TO JOIN ARY SCHOOL AND PASS THOKOZA STORE LOADING AND OFF WITH SAME ROUTE TO ULUNDI-PLAZA TAXI RANK.
12.13	FROM ULUNDI-P JOIN KING CETS	8 - ULUNDI TO EZIHLABENI (LOCAL) LAZA TAXI RANK TURN RIGHT TO JOIN PRINCESS MAGC HWAYOOPTO PASS ONDINI MUSEUM TURN LEFT TO ND/ AXI RANK WITH SAME ROUTE.)GO STREE AYINI AND E	T AND TURN LEFT TO JOIN KING DINIZULU AND TURN LEFT TO 3ACK TO JOIN P700 TOWARDS EZIHLABENI RESERVE AND BACK TO

		transport		
25		transport Department:		GAZETTE
1		Transport		LGKZNG35-2023-NOV
	Summer State	Province of KwaZulu-Natal		REGION: ALL
12.14	FROM ULUNDI - NQUNQE PRIMA THE ROAD AND TURN BACK TO DINDI RESERVE LOADING ALON LOADING AND C LOADING ALON	RY SCHOOL, PASS MLABA TRIBAL AUT TURN BACK TO P700 TURN LEFT TO KV P700, TURN LEFT TO NTABANKULU RES WITH P700 LOADING AND OFF LOADIN G THE ROAD AND TURN BACK TO P700 JFF LOADING ALONG THE ROAD AND TU	I PRINCESS MAGOGO AND TURN LEFT TO JOIN K IORITY SCHOOL, TURN LEFT TO NTILINGWE RES IATHUTHU, PROCEED TO NKONJANE LOADING AN ERVE LOADING AND OFF LOADING ALONG THE R 3 ALONG THE ROAD, TURN RIGHT WITH D1702 TC ROCEED AND PASS NHLUNGWANE HIGH SCHOC IRN BACK TO P700 TURN RIGHT WITH D1733 TO N ED AND TURN LEFT WITH HLUSHWANA PRIMARY ROUTE.	ERVE LOADING AND OFF LOADING ALONG ND OFF LOADING ALONG THE ROAD ,AND OAD. TURN BACK TO P700 PROCEED TO NJOMELWANE RESERVE LOADING AND OFF DL TURN LEFT TO ZILULWANE RESERVE IQULWANE RESERVE LOADING AND OFF
12.15	FROM ULUNDI F	16 - ULUNDI TO OKHUKHO (LOCAL) LAZA TAXI RANK TURN RIGHT TO JOIN ETSHWAYOIP700 PASS MGABABA RESI DI PLAZA TAXI RANK USING THE SAME F	PRINCESS MAGOGO STREET, AND TURN LEFT TC RVE LOADING AND OFF LOADING ALONG THE R OUTE.) JOIN KING DINIZULU HIGHWAY AND TURN DAD PROCEED TO OKHUKHO MINE AND TURN
12.16	FROM ULUNDI F	RESERVE LOADING AND OFF LOADING A	PRINCESS MAGOGO STREET AND TURN LEFT TO LONG THE ROAD PASS TSHENILOLWAZI SCHOOI IOOL AND TURN BACK TO ULUNDI-PLAZA TAXI RA	PROCEED TO DUMANENI AND PASS
12.17	FROM ULUNDI-F KING CETSHWA TURN BACK AT	YO AND TURN LEFT WITH D1700 PROCE HLOPHEKHULU RESERVE AND TURN B/	CESS MAGOGO STREET AND TURN LEFT TO KING ED TO HLOPHEKHULU TURN RIGHT TO D1715 PA .CK TO ULUNDI-PLAZA TAXI RANK USING THE SAM	SS KWAGIJIMA STORE AND TURN BACK AND
12.18	FROM ULUNDI F HIGHWAY PROC LOADING AND C P52/R66 AND TU TO EZIMFABENI ROAD, PROCEE LOADING ALON THULASIZWE RI HOSPITAL AND	EED TO JOIN P522,PROCEED TO MADA OFF LOADING ALONG THE ROAD, PROCI IRN LEFT WITH P487 TO KWACEZA PR RESERVE LOADING AND OFF LOADING D TO DAMBA RESERVE LOADING AND G THE ROAD,PROCEED TO KWA BRUSH ESERVE LOADING AND OFF LOADING AI	RIGHT TO JOIN PRINCESS MAGOGO STREET AND KA RESERVE LOADING AND OFF LOADING ALONG ED TO MAME RESERVE, LOADING AND OFF LOAD OCEED TO PHANGODE RESERVE LOADING AND O ALONG THE ROAD, PROCEED TO DLABANE RESE FF LOADING ALONG THE ROAD, PROCEED TO NH RESERVE LOADING AND OFF LOADING ALONG T .ONG THE ROAD, PROCEED TO KWADUVELA RES EED TO MPHONGOZINI SCHOOL LOADING AND	B THE ROAD, PROCEED TO NDINDE RESERVE DING ALONG THE ROAD PROCEED WITH DFF LOADIND ALONG THE ROAD, PROCEED RVE LOADING AND OFF LOADING ALONG THE HLONGA RESERVE LOADING AND OFF HE ROAD, TURN WITH D1722 TO ERVE, AND TURN LEFT TO THULASIZWE
12.19	FROM ULUNDI-1 LEFT TO JOIN P KWAMAHLEZA F TO JOIN P704,F OGODWENI RES TURN BACK WIT ULUNDI –PLAZA	244 AND PROCEED PASS NKONJENI AF RESERVE AND TURN RIGHT TO JOIN 225 ROCEED AND PASS IDLEBE STORE ANI SERVE PROCEED TO D1718 AND TURN IN P704 AND TURN RIGHT WITH D1719 T TAXI RANK USING THE SAME ROUTE.	CAL) RINCESS MAGOGO STREET AND TURN RIGHT TO EA, AND PROCEED TO MHLAHLANE RESERVE AN 2,PROCEED TO GOQO RESERVE, PROCEED TO K 7 TURN RIGHT TO D1718, PASS IDLEBE SCHOOL A RIGHT WITH P704 PASS MWELASE PRIMARY SCH O ISITETEMU RESERVE LOADING AND OFF LOAD	ID TURN RIGHT TO JOIN P704 PROCEED TO WANGENETSHENI RESERVE AND TURN BACK ND TURN RIGHT WITH 2293 PROCEED TO IOOL PROCEED TO MLOVU RESERVE AND
12.20	FROM ULUNDI F TO P522 PASS N ROAD PROCEE LOADING AND O	NDINDE RESERVE PROCEED PASS KWA D PASS SONKESHANA PRIMARY SCHOO DFF LOADING ALONG THE ROAD PROCE	PRINCESS MAGOGO STREET AND TURN RIGHT TI WAME TURN LEFT WITH D1820 TO OSUTU RESER DL LOADING AND OFF LOADING ALONG THE ROAD ED AND PASS QUEEN KAMSWELI SCHOOL LOADI IFF LOADING ALONG THE ROAD AND TURN BACK	VE LOADING AND OFF LOADING ALONG THE D,PROCEED AND PASS OSUTHU SCHOOL NG AND OFF LOADING ALONG THE ROAD
12.21	FROM ULUNDI F TURN RIGHT TO LANDULWAZI PI) JOIN R34 LOADING AND OFF LOADING RIMARY SCHOOL AND PROCEED TO ESI RIMARY SCHOOL LOADING AND OFF LO	IOIN PRINCESS MAGOGO STREET AND TURN LEF ALONG THE ROAD PROCEED AND PASS MAKHOS GODIPHOLA RESERVE LOADING AND OFF LOADIN ADING ALONG THE ROAD AND TURN BACK TO UL	SINI RESERVE AND TURN RIGHT TO NG ALONG THE ROAD, PROCEED AND PASS
12.22	FROM ULUNDI F PROCEED TO U PROCEED AND STORE LOADING LOADING ALON PENTECOSTAL	LUNDI 19 WITH P52 AND TURN RIGHT TO CROSS MAPHOMA BRIDGE PASS MPOF G AND OFF LOADING ALONG THE ROAD G THE ROAD AND TURN LEFT PASS MPI CHURCH LOADING AND OFF LOADING A) OIN PRINCESS MAGOGO STREET AND TURN LEF OJ JOIN R34, PROCEED TO EMAKHOSINI RESERVE AZANA CRÈCHE PROCEED TO P47 AND TURN RIG PROCEED AND TURN RIGHT WITH PASS BUHLEB INGAMHLOPHE POLICE STATION LOADING AND C LONG THE ROAD PROCEED WITH D 3142 LOADIN RVE AND TURN BACK TO ULUNDI-PLAZA TAXI RA	LOADING AND OFF LOADING ALONG THE HT TO DENNY DALTON PASS MDUMEZWENI ELANGA SCHOOL LOADING AND OFF FF LOADING ALONG THE ROAD PASS G AND OFF LOADING ALONG THE ROAD AND
12.23	FROM ULUNDI - PROCEED TO U OFF LOADING A PROCEED TO P	LUNDI 19 WITH R 66 TO JOIN R34 PASS LONG THE ROAD PROCEED WITH P432 250,LOADING AND OFF LOADING ALONG	STANCE) JOIN PRINCESS MAGOGO STREET AND TURN LE EMAKHOSINI RESERVE AND TURN LEFT TO BABA TO BABANAGO PASS KONINGSDAL FARM PROCE THE ROAD TURN RIGHT TO JOIN P48 PROCEED ED TO BABANANGO TAXI RANK AND TURN BACK	NANGO RESERVE WITH P432 LOADING AND EED AND CROSS MPEMBENI BRIDGE TO BABANANGO LOADING AND OFF LOADING
12.24	FROM ULUNDI-F TO JOIN P522,PI LOADING ALON- LEFT TO KWA-C LOADING AND C DAMBA RESER\ PROCEED TO K LOADING ALON-	ROCEED TO MADAKA RESERVE LOADIN G THE ROAD, PROCEED TO MAME RESS EZA PROCEED TO PHANGODE RESERV DFF LOADING ALONG THE ROAD, PROCI ZE LOADING AND OFF LOADING AND OF WA-BRUSH RESERVE LOADING AND OF G THE ROAD, PROCEED TO KWADUVEL	(LONG DISTANCE) PRINCESS MAGOGO STREET AND TURN RIGHT T G AND OFF LOADING ALONG THE ROAD, PROCEE RVE, LOADING AND OFF LOADING ALONG THE RC E LOADING AND OFF LOADING ALONG THE ROAD ED TO DLABANE RESERVE LOADING AND OFF LO THE ROAD, PROCEED TO NHLONGA RESERVE LO F LOADING ALONG THE ROAD, TURN WITH D172 1 A RESERVE PROCEED TO P487 TURN RIGHT TO KWADUVELA USING THE SAME ROUTE.	ED TO NDINDE RESERVE LOADING AND OFF OAD PROCEED WITH P522\ R66 AND TURN , PROCEED TO EZIMFABENI RESERVE, OADING ALONG THE ROAD, PROCEED TO ADING AND OFF LOADING ALONG THE ROAD, TO THULASIZWE RESERVE LOADING AND OFF
12.25	FROM ULUNDI F		PRINCESS MAGOGO STREET AND TURN LEFT TO ROCEED TO DUMANENI RESERVE LOADING AND	





LGKZNG35-2023-NOV

REGION: ALL

 12.26
 KZPRERC2798304 - ULUNDI TO DUNDEE (LONG DISTANCE)

 FROM ULUNDI TAXI RANK TURN RIGHT TO JOIN PRINCESS MAGOGO AND TURN LEFT TO JOIN KING DINIZULU HIGHWAY JOIN R66, PROCEED TO ULUNDI 19 AND TURN RIGHT TO JOIN R34 PROCEED AND TURN LEFT TO JOIN R33, TURN LEFT AND PROCEED WITH R33 TO DUNDEE AND TURN RIGHT TAXI RANK. OFFLOAD AND LOAD PASSENGERS BACK TO ULUNDI USING THE SAME ROUTE.

 12.27
 KZPRERC2798402 - ULUNDI TO LADYSMITH (LONG DISTANCE)

 FROM ULUNDI TAXI RANK TURN RIGHT TO JOIN PRINCESS MAGOGO STREET, TURN LEFT TO JOIN KING DINUZULU HIGHWAY, PROCEED TO ULUNDI 19 TURN RIGHT TO JOIN R34, PROCEED TO DO JOIN PRINCESS MAGOGO STREET, TURN LEFT TO JOIN KING DINUZULU HIGHWAY, PROCEED TO ULUNDI 19 TURN RIGHT TO JOIN R34, PROCEED TO R30, PROCEED TO R602, PROCEED TO N11 BECOMING NEWCASTLE ROAD, PROCEED TO LADYSMITH TAXI RANK ON QUEEN STREET OFF LOADING AND LOADING AND BACK TO ULUNDI USING THE SAME ROUTE.

		transport		GAZETTE
2		Department: Transport Province of KwaZulu-Natal		LGKZNG35-2023-NOV REGION: ALL
	ALLER SUR			
1) 3)	Applicant: HB M ID NO. 55112200		2) 4)	Gazette Number: LGKZNG35-2023-NOV Applicant Address: P O BOX 50261 ULUNDI
5)	Existing Licenc ID NO. NOT APP	e Holder: NOT APPLICABLE 'LICABLE	6)	3838 Existing Licence Holder Address: NOT APPLICABLE
7) 9)	Type of applicat Vehicle Type: M Region: ZULUL/		8) 10)	Operating Licence Number: LGKZN0803000321 1 X 15 (SEATED) + 0 (STANDING)
11) 12.1	KZPRERC27970 FROM ULUNDI F GUMEDE STREE LOADING AND C	30 - ULUNDI TO MABEDLANA (LOCAL) ILAZA TAXI RANK TURN RIGHT TO JOIN PRINCESS M T WHICH BECOMES UMKHULUTSHANE STREET ANI) TURN TO JOIN E RESERVOIR T	KING DINIZULU GO STRAIGHT AND TURN LEFT WITH INKOSI P734 ROAD TO NDLOVANE HIGH SCHOOL ROAD.GO STRAIGHT, ANKS TOWARDS MHLAHLANE RESERVE LOADING AND NG THE SAME ROUTE.
12.2	FROM ULUNDI F	G THE ROAD STRAIGHT AND PASS MAQHINGA HIGH	SCHOOL TURN	KING DINIZULU STRAIGHT TO MKHAZANE LOADING AND OFF- RIGHT TOWARDS GODLUMKHONTO PRIMARY SCHOOL AND TURN FURN BACK TO ULUNDI PLAZA TAXI RANK USING THE SAME
12.3	FROM ULUNDI F PASS UNIT C LC SECTION D AND	ADING AND OFF LOADING ALONG THE ROAD PASS, TURN LEFT TO JOIN DR. DENNIS MADIDE STREET F N RIGHT TO JON F.T MDLALOSE STREET LOADING A	PRINCE DABUL PROCEEDING TO	T AND TURN LEFT JOIN KING ZWELITHINI STREET PROCEED AND AMANZI SCHOOL TURN RIGHT TO JOIN KING SHAKA STREET TO EMTHONJANENI STREET LOADING AND OFF LOADING ALONG G ALONG THE ROAD. TURN BACK TO ULUNDI PLAZA TAXI RANK
12.4	FROM ULUNDI F		OL TURN RIGHT	IRN RIGHT TO JOIN KING DINIZULU ROAD LOADING AND OFF TO JOIN P702 LOADING AND OFF LOADING ALONG THE ROAD K USING THE SAME ROUTE.
12.5	FROM ULUNDI F JOIN P244\MAYI PROCEED TO K LOADING ALON	WANE-MASHONA JUNCTION TURN RIGHT WITH D172 WAPHINDANGENE RESERVE LOADING AND OFF LOA	21 TO NKONJEN DING ALONG TI	ET AND TURN RIGHT TO JOIN KING DINIZULU AND TURN LEFT TO HOSPITAL LOADING AND OFF LOADING ALONG THE ROAD HE ROAD, PROCEED TO KWANGILAZI STORE LOADING AND OFF (A AND TURN RIGHT WITH P244 BACK TO ULUNDI PLAZA TAXI
12.6	FROM ULUNDI F	PROCEED TO MHLAHLANE RESERVE LOADING AND	OFF LOADING	T AND TURN RIGHT TO JOIN KING DINIZULU STREET AND TURN ALONG THE ROAD,PASS THWASANE HIGH SCHOOL PROCEED TO BACK TO ULUNDI PLAZA TAXI RANK USING THE SAME ROUTES.
12.7	FROM ULUNDI F RIGHT TO JOIN ROAD AND PRO ALONG THE RO LOMO RESERVE PROCEED WITH	P702 PROCEED AND PASS MASHONA, PASS ST FRAI CEED TO XOLO LOADING AND OFF LOADING ALONG AD AND TURN LEFT TO XASANA RESERVE LOADING LOADING AND OFF LOADING ALONG THE ROAD .PF	NSIS, PASS KWA G THE ROAD PF AND OFF LOAD ROCEED TO ISIP DADING ALONG	T AND TURN RIGHT TO JOIN KING DINIZULU HIGHWAY AND TURN VUTHELA RESERVE, LOADING AND OFF LOADING ALONG THE IOCEED TO ISPHIVA RESERVELOMO LOADING AND OFF LOADING ING ALONG THE ROAD AND TURN BACK TO P702 PROCEED TO HIVA RESERVE LOADING AND OFF LOADING ALONG THE ROAD THE ROAD AND PASS MTHUNZIWOXOLO SCHOOL PROCEED INDI PLAZA TAXI RANK USING THE SAME ROUTE.
12.8	FROM ULUNDI F RIGHT TO JOIN RESERVE LOAD	P702 AND PROCEED TO NTANDAKUWELA RESERVE	LOADING AND O D TO SANGOYA	T AND TURN RIGHT TO JOIN KING DINIZULU HIGHWAY, TURN FF LOADING ALONG THE ROAD, PROCEED TO MANEKWANE NE RESERVE LOADING AND OFF LOADING AND OFF LOADING E ROUTE.
12.9	FROM ULUNDI-F WITH P702 AND			ET AND TURN RIGHT TO JOIN KING DINIZULU AND TURN RIGHT IG THE ROAD, PASS WELA PRIMARY SCHOOL AND TURN BACK
12.10	FROM ULUNDI -	20 - ULUNDI TO ZONDELA (LOCAL) PLAZA TAXI RANK TURN LEFT TO JOIN PRINCESS M NDE STREET, PASS KING MAGEBA PUBLIC SCHOOL .		JRN LEFT TO JOIN KING ZWELITHINI ROAD, AND TURN RIGHT TO LUNDI –PLAZA TAXI RANK WITH SAME ROUTE.
12.11	FROM ULUNDI – KING CETSHWA LOADING ALON	YO HIGHWAY\P700 TURN RIGHT TOWARDS THENGIS G THE ROAD PROCEED TO THOKOZA RESERVE AND	SANGAYE PRIMA	ET, AND TURN LEFT TO JOIN KING DINIZULU, TURN LEFT TO JOIN RRY SCHOOL AND PASS THOKOZA STORE LOADING AND OFF WITH SAME ROUTE TO ULUNDI-PLAZA TAXI RANK.
12.12	FROM ULUNDI-F			T AND TURN LEFT TO JOIN KING DINIZULU AND TURN LEFT TO ACK TO JOIN P700 TOWARDS EZIHLABENI RESERVE AND BACK TO
12.13	FROM ULUNDI - NQUNQE PRIMA THE ROAD AND TURN BACK TO DINDI RESERVE LOADING ALON LOADING AND C LOADING ALON	RY SCHOOL, PASS MLABA TRIBAL AUTHORITY SCH TURN BACK TO P700 TURN LEFT TO KWATHUTHU, P P700,TURN LEFT TO NTABANKULU RESERVE LOADII WITH P700 LOADING AND OFF LOADING ALONG THI 3 THE ROAD AND TURN BACK TO P700 PROCEED AN FF LOADING ALONG THE ROAD AND TURN BACK TC	DOL, TURN LEFT PROCEED TO NK NG AND OFF LO E ROAD ,TURN F ID PASS NHLUN 9 P700 TURN RIC	URN LEFT TO JOIN KING CETSHWAYO HIGHWAY \P700 PASS TO NTILINGWE RESERVE LOADING AND OFF LOADING ALONG ONJANE LOADING AND OFF LOADING ALONG THE ROAD ,AND ADING ALONG THE ROAD. TURN BACK TO P700 PROCEED TO NGHT WITH D1702 TO NJOMELWANE RESERVE LOADING AND OFF GWANE HIGH SCHOOL TURN LEFT TO ZILULWANE RESERVE SHT WITH D1733 TO NQULWANE RESERVE LOADING AND OFF LUSHWANA PRIMARY SCHOOL TO BHEKIMBAZO RESERVE AND

		transport Department: Transport	GAZETTE LGKZNG35-2023-NOV REGION: ALL
12.14	KZPRERC 27077	Province of KwaZulu-Natal 16 - ULUNDI TO OKHUKHO (LOCAL)	REGION: ALL
12.14	FROM ULUNDI F	PLAZA TAXI RANK TURN RIGHT TO JOIN PRINCESS M	AGOGO STREET, AND TURN LEFT TO JOIN KING DINIZULU HIGHWAY AND TURN IG AND OFF LOADING ALONG THE ROAD PROCEED TO OKHUKHO MINE AND TURN
12.15	FROM ULUNDI F	RESERVE LOADING AND OFF LOADING ALONG THE F	AGOGO STREET AND TURN LEFT TO KING CETSHWAYO\P700 AND TURN RIGHT IOAD PASS TSHENILOLWAZI SCHOOL PROCEED TO DUMANENI AND PASS IRN BACK TO ULUNDI-PLAZA TAXI RANK USING THE SAME ROUTE.
12.16	FROM ULUNDI-F		GO STREET AND TURN LEFT TO KING DINIZULU HIGHWAY AND TURN LEFT TO HEKHULU TURN RIGHT TO D1715 PASS KWAGIJIMA STORE AND TURN BACK AND IDI-PLAZA TAXI RANK USING THE SAME ROUTE.
12.17	FROM ULUNDI F HIGHWAY PROC LOADING AND C P52/R66 AND TU TO EZIMFABENI ROAD, PROCEE LOADING ALON THULASIZWE RI HOSPITAL AND	CEED TO JOIN P522, PROCEED TO MADAKA RESERVE OFF LOADING ALONG THE ROAD, PROCEED TO MAMI INN LEFT WITH P487 TO KWACEZA PROCEED TO P RESERVE LOADING AND OFF LOADING ALONG THE D TO DAMBA RESERVE LOADING AND OFF LOADING G THE ROAD, PROCEED TO KWA BRUSH RESERVE LO ESERVE LOADING AND OFF LOADING ALONG THE R	IN PRINCESS MAGOGO STREET AND TURN RIGHT TO JOIN KING DINUZULU LOADING AND OFF LOADING ALONG THE ROAD, PROCEED TO NDINDE RESERVE E RESERVE, LOADING AND OFF LOADING ALONG THE ROAD PROCEED WITH HANGODE RESERVE LOADING AND OFF LOADIND ALONG THE ROAD, PROCEED ROAD, PROCEED TO DLABANE RESERVE LOADING AND OFF LOADING ALONG THE ALONG THE ROAD, PROCEED TO NHLONGA RESERVE LOADING AND OFF JOAND, PROCEED TO DIABANE RESERVE, AND TITH D1722 TO DAD, PROCEED TO KWADUVELA RESERVE, AND TURN LEFT TO THULASIZWE HONGOZINI SCHOOL LOADING AND OFF LOADING ALONG THE ROAD AND BACK TO
12.18	FROM ULUNDI-1 LEFT TO JOIN P KWAMAHLEZA F TO JOIN P704,F OGODWENI RES TURN BACK WIT	244 AND PROCEED PASS NKONJENI AREA, AND PRO RESERVE AND TURN RIGHT TO JOIN 2292,PROCEED PROCEED AND PASS IDLEBE STORE AND TURN RIGH SERVE PROCEED TO D1718 AND TURN RIGHT WITH	GOGO STREET AND TURN RIGHT TO JOIN KING DINIZULU HIGHWAY AND TURN DCEED TO MHLAHLANE RESERVE AND TURN RIGHT TO JOIN P704 PROCEED TO TO GOQO RESERVE, PROCEED TO KWANGENETSHENI RESERVE AND TURN BACK T TO D1718 ,PASS IDLEBE SCHOOL AND TURN RIGHT WITH 2293 PROCEED TO P704 PASS MWELASE PRIMARY SCHOOL PROCEED TO MLOVU RESERVE AND J RESERVE LOADING AND OFF LOADING ALONG THE ROAD AND TURN BACK TO
12.19	FROM ULUNDI F TO P522 PASS N ROAD PROCEE LOADING AND C	NDINDE RESERVE PROCEED PASS KWAMAME TURN D PASS SONKESHANA PRIMARY SCHOOL LOADING / DFF LOADING ALONG THE ROAD PROCEED AND PAS	AGOGO STREET AND TURN RIGHT TO JOIN KING DINIZULU HIGHWAY PROCEED LEFT WITH D1820 TO OSUTU RESERVE LOADING AND OFF LOADING ALONG THE AND OFF LOADING ALONG THE ROAD ,PROCEED AND PASS OSUTHU SCHOOL S QUEEN KAMSWELI SCHOOL LOADING AND OFF LOADING ALONG THE ROAD ALONG THE ROAD AND TURN BACK TO ULUNDI PLAZA TAXI RANK USING THE
12.20	FROM ULUNDI F TURN RIGHT TO LANDULWAZI PI) JOIN R34 LOADING AND OFF LOADING ALONG THE RIMARY SCHOOL AND PROCEED TO ESIGODIPHOLA RIMARY SCHOOL LOADING AND OFF LOADING ALON	SS MAGOGO STREET AND TURN LEFT TO JOIN KING DINIZULU HIGHWAY AND ROAD PROCEED AND PASS MAKHOSINI RESERVE AND TURN RIGHT TO RESERVE LOADING AND OFF LOADING ALONG THE ROAD, PROCEED AND PASS G THE ROAD AND TURN BACK TO ULUNDI PLAZA TAXI RANK USING THE SAME
12.21	FROM ULUNDI F PROCEED TO U PROCEED AND STORE LOADING LOADING ALON PENTECOSTAL	LUNDI 19 WITH P52 AND TURN RIGHT TO JOIN R34, F CROSS MAPHOMA BRIDGE PASS MPOFAZANA CRÉC G AND OFF LOADING ALONG THE ROAD PROCEED A G THE ROAD AND TURN LEFT PASS MPUNGAMHLOP CHURCH LOADING AND OFF LOADING ALONG THE R	SS MAGOGO STREET AND TURN LEFT TO JOIN KING DINIZULU HIGHWAY ROCEED TO EMAKHOSINI RESERVE LOADING AND OFF LOADING ALONG THE HE PROCEED TO P47 AND TURN RIGHT TO DENNY DALTON PASS MDUMEZUVENI ND TURN RIGHT WITH PASS BUHLEBELANGA SCHOOL LOADING AND OFF HE POLICE STATION LOADING AND OFF LOADING ALONG THE ROAD PASS OAD PROCEED WITH D 3142 LOADING AND OFF LOADING ALONG THE ROAD AND INN BACK TO ULUNDI-PLAZA TAXI RANK USING THE SAME ROUTE.
12.22	FROM ULUNDI – PROCEED TO U OFF LOADING A PROCEED TO P	LUNDI 19 WITH R 66 TO JOIN R34 PASS EMAKHOSINI LONG THE ROAD PROCEED WITH P432 TO BABANAO 250,LOADING AND OFF LOADING ALONG THE ROAD	ESS MAGOGO STREET AND TURN LEFT TO JOIN KING DINIZULU HIGHWAY, AND RESERVE AND TURN LEFT TO BABANANGO RESERVE WITH P432 LOADING AND GO PASS KONINGSDAL FARM PROCEED AND CROSS MPEMBENI BRIDGE TURN RIGHT TO JOIN P48 PROCEED TO BABANANGO LOADING AND OFF LOADING JANGO TAXI RANK AND TURN BACK TO ULUNDI –PLAZA TAXI RANK USING THE
12.23	FROM ULUNDI-F TO JOIN P522,P LOADING ALON- LEFT TO KWA-C LOADING AND C DAMBA RESER\ PROCEED TO K LOADING ALON	ROCEED TO MADAKA RESERVE LOADING AND OFF L G THE ROAD, PROCEED TO MAME RESERVE, LOADIN EZA PROCEED TO PHANGODE RESERVE LOADING A DFF LOADING ALONG THE ROAD, PROCEED TO DLAB /E LOADING AND OFF LOADING AND OFF LOADING A WA-BRUSH RESERVE LOADING AND OFF LOADING A	AGOGO STREET AND TURN RIGHT TO JOIN KING DINIZULU HIGHWAY PROCEED OADING ALONG THE ROAD, PROCEED TO NDINDE RESERVE LOADING AND OFF KG AND OFF LOADING ALONG THE ROAD PROCEED WITH F522 R66 AND TURN ND OFF LOADING ALONG THE ROAD, PROCEED TO EZIMFABENI RESERVE, AND RESERVE LOADING AND OFF LOADING ALONG THE ROAD, PROCEED TO 'ROCEED TO NHLONGA RESERVE LOADING AND OFF LOADING ALONG THE ROAD, LONG THE ROAD, TURN WITH D172 TO THULASIZWE RESERVE LOADING AND OFF ROCEED TO P487 TURN RIGHT TO JOIN R34, TURN RIGHT AND PROCEED TO
12.24	FROM ULUNDI F		AGOGO STREET AND TURN LEFT TO JOIN KING DINUZULU AND TURN LEFT TO DUMANENI RESERVE LOADING AND OFFLOADING AND BACK THROUGH THE SAME
12.25	FROM ULUNDI 1 ULUNDI 19 AND) AND TURN LEFT TO JOIN KING DINIZULU HIGHWAY JOIN R66, PROCEED TO TO JOIN R33, TURN LEFT AND PROCEED WITH R33 TO DUNDEE AND TURN RIGHT SING THE SAME ROUTE.
12.26	KZPRERC27984 FROM ULUNDI T	02 - ULUNDI TO LADYSMITH (LONG DISTANCE) FAXI RANK TURN RIGHT TO JOIN PRINCESS MAGOG	O STREET, TURN LEFT TO JOIN KING DINUZULU HIGHWAY, PROCEED TO ULUNDI DEE PROCEED TO R602, PROCEED TO N11 BECOMING NEWCASTLE ROAD,



transport Department: Transport Province of KwaZulu-Natal

GAZETTE LGKZNG35-2023-NOV REGION: ALL

		transport		GAZETTE
Q		Department:		LGKZNG35-2023-NOV
4		Transport Province of KwaZulu-Natal		REGION: ALL
1)	Application Nun	nber: APP0163648	2)	Gazette Number: LGKZNG35-2023-NOV
3)	Applicant: TB M ID NO. 71072157 Association: MA		4)	Applicant Address: PO BOX 309 MAHLABATHINI 3865
5)	Existing Licence ID NO. NOT APP	9 Holder: NOT APPLICABLE LICABLE	6)	Existing Licence Holder Address: NOT APPLICABLE
7)	Type of applicat	ion: ADD AUTHORISATIONS/ROUTES	8)	Operating Licence Number: LGKZN0803001305
9)	Vehicle Type: M		10)	1 X 15 (SEATED) + 0 (STANDING)
11) 12.1	Region: ZULULA	30 - ULUNDI TO MABEDLANA (LOCAL)		
	FROM ULUNDI P GUMEDE STREE LOADING AND C	LAZA TAXI RANK TURN RIGHT TO JOIN PRINCESS MAGO	JRN TO JOIN ESERVOIR T	
12.2	FROM ULUNDI P	3 THE ROAD STRAIGHT AND PASS MAQHINGA HIGH SCH	HOOL TURN	KING DINIZULU STRAIGHT TO MKHAZANE LOADING AND OFF- RIGHT TOWARDS GODLUMKHONTO PRIMARY SCHOOL AND TURN FURN BACK TO ULUNDI PLAZA TAXI RANK USING THE SAME
12.3	FROM ULUNDI P	28 - ULUNDI TO UNIT A (LOCAL) LAZA TAXI RANK TURN RIGHT TO JOIN PRINCESS MAG(AD TURN LEFT TO JOIN MFOLOZI STREET AND TURN BA	OGO AND TU ACK TO ULUN	IRN LEFT TO JOIN KING DINIZULU STREET, TURN LEFT TO JOIN IDI PLAZA TAXI RANK USING THE SAME ROUTE.
12.4	FROM ULUNDI P PASS UNIT C LO SECTION D AND	ADING AND OFF LOADING ALONG THE ROAD PASS, PRI TURN LEFT TO JOIN DR. DENNIS MADIDE STREET PRO I RIGHT TO JON F.T MDLALOSE STREET LOADING AND	INCE DABUL	T AND TURN LEFT JOIN KING ZWELITHINI STREET PROCEED AND AMANZI SCHOOL TURN RIGHT TO JOIN KING SHAKA STREET TO EMTHONJANENI STREET LOADING AND OFF LOADING ALONG G ALONG THE ROAD. TURN BACK TO ULUNDI PLAZA TAXI RANK
12.5	FROM ULUNDI P LOADING ALONG		URN RIGHT	IRN RIGHT TO JOIN KING DINIZULU ROAD LOADING AND OFF TO JOIN P702 LOADING AND OFF LOADING ALONG THE ROAD K USING THE SAME ROUTE.
12.6	FROM ULUNDI P JOIN P244\MAYIV PROCEED TO KV	NANE-MASHONA JUNCTION TURN RIGHT WITH D1721 TO WAPHINDANGENE RESERVE LOADING AND OFF LOADIN 3 THE ROAD, PROCEED WITH D1717 TO VEZUNYAWO A	O NKONJEN	ET AND TURN RIGHT TO JOIN KING DINIZULU AND TURN LEFT TO HOSPITAL LOADING AND OFF LOADING ALONG THE ROAD HE ROAD, PROCEED TO KWANGILAZI STORE LOADING AND OFF A AND TURN RIGHT WITH P244 BACK TO ULUNDI PLAZA TAXI
12.7	FROM ULUNDI P LEFT WITH P244	PROCEED TO MHLAHLANE RESERVE LOADING AND OF	FF LOADING	I AND TURN RIGHT TO JOIN KING DINIZULU STREET AND TURN ALONG THE ROAD,PASS THWASANE HIGH SCHOOL PROCEED TO BACK TO ULUNDI PLAZA TAXI RANK USING THE SAME ROUTES.
12.8	FROM ULUNDI P RIGHT TO JOIN I ROAD AND PRO ALONG THE RO/ LOMO RESERVE PROCEED WITH	2702 PROCEED AND PASS MASHONA, PASS ST FRANSIS CEED TO XOLO LOADING AND OFF LOADING ALONG TH AD AND TURN LEFT TO XASANA RESERVE LOADING ANI LOADING AND OFF LOADING ALONG THE ROAD ,PROC	S, PASS KW/ HE ROAD PF D OFF LOAD CEED TO ISIF DING ALONG	T AND TURN RIGHT TO JOIN KING DINIZULU HIGHWAY AND TURN IVUTHELA RESERVE, LOADING AND OFF LOADING AND OFF LOADING IOCEED TO ISPHIVA RESERVELIOMO LOADING AND OFF LOADING ING ALONG THE ROAD AND TURN BACK TO P702 PROCEED TO HIVA RESERVE LOADING AND OFF LOADING ALONG THE ROAD THE ROAD AND PASS MTHURZIWOXOLO SCHOOL PROCEED INDI PLAZA TAXI RANK USING THE SAME ROUTE.
12.9	FROM ULUNDI P RIGHT TO JOIN I RESERVE LOAD	P702 AND PROCEED TO NTANDAKUWELA RESERVE LOA	ADING AND O O SANGOYA	F AND TURN RIGHT TO JOIN KING DINIZULU HIGHWAY, TURN OFF LOADING ALONG THE ROAD, PROCEED TO MANEKWANE NE RESERVE LOADING AND OFF LOADING AND OFF LOADING E ROUTE.
12.10	FROM ULUNDI-P WITH P702 AND			ET AND TURN RIGHT TO JOIN KING DINIZULU AND TURN RIGHT IG THE ROAD, PASS WELA PRIMARY SCHOOL AND TURN BACK
12.11	FROM ULUNDI -	20 - ULUNDI TO ZONDELA (LOCAL) PLAZA TAXI RANK TURN LEFT TO JOIN PRINCESS MAG IDE STREET, PASS KING MAGEBA PUBLIC SCHOOL AND		JRN LEFT TO JOIN KING ZWELITHINI ROAD, AND TURN RIGHT TO LUNDI –PLAZA TAXI RANK WITH SAME ROUTE.
12.12	FROM ULUNDI – KING CETSHWA		IGAYE PRIMA	ET, AND TURN LEFT TO JOIN KING DINIZULU, TURN LEFT TO JOIN RY SCHOOL AND PASS THOKOZA STORE LOADING AND OFF WITH SAME ROUTE TO ULUNDI-PLAZA TAXI RANK.
12.13	FROM ULUNDI-P JOIN KING CETS			T AND TURN LEFT TO JOIN KING DINIZULU AND TURN LEFT TO AACK TO JOIN P700 TOWARDS EZIHLABENI RESERVE AND BACK TO

		transport Department: Transport	GAZETTE LGKZNG35-2023-NOV
	Statistics Statis	Province of KwaZulu-Natal	REGION: ALL
12.14	FROM ULUNDI - NQUNQE PRIMA THE ROAD AND TURN BACK TO DINDI RESERVE LOADING ALON LOADING AND C LOADING ALON	RY SCHOOL, PASS MLABA TRIBAL AUTHOI TURN BACK TO P700 TURN LEFT TO KWAT P700,TURN LEFT TO NTABANKULU RESER WITH P700 LOADING AND OFF LOADING A 3 THE ROAD AND TURN BACK TO P700 PRI DF LOADING ALONG THE ROAD AND TURN	RINCESS MAGOGO AND TURN LEFT TO JOIN KING CETSHWAYO HIGHWAY 1700 PASS RITY SCHOOL, TURN LEFT TO NTILINGWE RESERVE LOADING AND OFF LOADING ALONG HUTHU, PROCEED TO NKONJANE LOADING AND OFF LOADING ALONG THE ROAD, AND VE LOADING AND OFF LOADING ALONG THE ROAD. TURN BACK TO P700 PROCEED TO LONG THE ROAD, TURN RIGHT WITH D1702 TO NJOMELWANE RESERVE LOADING AND OFF OCEED AND PASS NHLUNGWANE HIGH SCHOOL TURN LEFT TO ZILULWANE RESERVE 1 BACK TO P700 TURN RIGHT WITH D1733 TO NQULWANE RESERVE LOADING AND OFF 0 AND TURN LEFT WITH HLUSHWANA PRIMARY SCHOOL TO BHEKIMBAZO RESERVE AND JTE.
12.15	FROM ULUNDI F		INCESS MAGOGO STREET, AND TURN LEFT TO JOIN KING DINIZULU HIGHWAY AND TURN VE LOADING AND OFF LOADING ALONG THE ROAD PROCEED TO OKHUKHO MINE AND TURN JTE.
12.16	FROM ULUNDI F	RESERVE LOADING AND OFF LOADING ALC	INCESS MAGOGO STREET AND TURN LEFT TO KING CETSHWAYO'P700 AND TURN RIGHT ING THE ROAD PASS TSHENILOLWAZI SCHOOL PROCEED TO DUMANENI AND PASS DL AND TURN BACK TO ULUNDI-PLAZA TAXI RANK USING THE SAME ROUTE.
12.17	FROM ULUNDI-F	YO AND TURN LEFT WITH D1700 PROCEED	SS MAGOGO STREET AND TURN LEFT TO KING DINIZULU HIGHWAY AND TURN LEFT TO 0 TO HLOPHEKHULU TURN RIGHT TO D1715 PASS KWAGIJIMA STORE AND TURN BACK AND K TO ULUNDI-PLAZA TAXI RANK USING THE SAME ROUTE.
12.18	FROM ULUNDI F HIGHWAY PROC LOADING AND C P52/R66 AND TU TO EZIMFABENI ROAD, PROCEE LOADING ALON THULASIZWE RI HOSPITAL AND	EED TO JOIN P522, PROCEED TO MADAKA OFF LOADING ALONG THE ROAD, PROCEEL IRN LEFT WITH P487 TO KWACEZA PROC RESERVE LOADING AND OFF LOADING ALD D TO DAMBA RESERVE LOADING AND OFF G THE ROAD, PROCEED TO KWA BRUSH RE SERVE LOADING AND OFF LOADING ALD	SHT TO JOIN PRINCESS MAGOGO STREET AND TURN RIGHT TO JOIN KING DINUZULU RESERVE LOADING AND OFF LOADING ALONG THE ROAD, PROCEED TO NDINDE RESERVE D TO MAME RESERVE, LOADING AND OFF LOADING ALONG THE ROAD PROCEED WITH IEED TO PHANGODE RESERVE LOADING AND OFF LOADIND ALONG THE ROAD, PROCEED ONG THE ROAD, PROCEED TO DLABANE RESERVE LOADING AND OFF LOADING ALONG THE LOADING ALONG THE ROAD, PROCEED TO NHLONGA RESERVE LOADING AND OFF SERVE LOADING AND OFF LOADING AND THE ROAD, PROCEED NG THE ROAD, PROCEED TO KUADUVELA RESERVE, AND TURN LEFT TO THULASIZWE ED TO MPHONGOZINI SCHOOL LOADING AND OFF LOADING ALONG THE ROAD, PROCEED
12.19	FROM ULUNDI-T LEFT TO JOIN P KWAMAHLEZA F TO JOIN P704,F OGODWENI RES TURN BACK WIT	244 AND PROCEED PASS NKONJENI AREA RESERVE AND TURN RIGHT TO JOIN 2292,F ROCEED AND PASS IDLEBE STORE AND T SERVE PROCEED TO D1718 AND TURN RI(.) ICESS MAGOGO STREET AND TURN RIGHT TO JOIN KING DINIZULU HIGHWAY AND TURN X, AND PROCEED TO MHLAHLANE RESERVE AND TURN RIGHT TO JOIN P704 PROCEED TO ROCEED TO GOQO RESERVE, PROCEED TO KWANGENETSHENI RESERVE AND TURN BACK URN RIGHT TO D1718, PASS IDLEBE SCHOOL AND TURN RIGHT WITH 2293 PROCEED TO GHT WITH P704 PASS MWELASE PRIMARY SCHOOL PROCEED TO MLOVU RESERVE AND SITETEMU RESERVE LOADING AND OFF LOADING ALONG THE ROAD AND TURN BACK TO
12.20	FROM ULUNDI F TO P522 PASS N ROAD PROCEE LOADING AND O	IDINDE RESERVE PROCEED PASS KWAMA D PASS SONKESHANA PRIMARY SCHOOL I DFF LOADING ALONG THE ROAD PROCEED	INCESS MAGOGO STREET AND TURN RIGHT TO JOIN KING DINIZULU HIGHWAY PROCEED ME TURN LEFT WITH D1820 TO OSUTU RESERVE LOADING AND OFF LOADING ALONG THE LOADING AND OFF LOADING ALONG THE ROAD ,PROCEED AND PASS OSUTHU SCHOOL AND PASS QUEEN KAMSWELI SCHOOL LOADING AND OFF LOADING ALONG THE ROAD E LOADING ALONG THE ROAD AND TURN BACK TO ULUNDI PLAZA TAXI RANK USING THE
12.21	FROM ULUNDI F TURN RIGHT TO LANDULWAZI PI) JOIN R34 LOADING AND OFF LOADING AL RIMARY SCHOOL AND PROCEED TO ESIGC RIMARY SCHOOL LOADING AND OFF LOAD	N PRINCESS MAGOGO STREET AND TURN LEFT TO JOIN KING DINIZULU HIGHWAY AND ONG THE ROAD PROCEED AND PASS MAKHOSINI RESERVE AND TURN RIGHT TO DDIPHOLA RESERVE LOADING AND OFF LOADING ALONG THE ROAD, PROCEED AND PASS ING ALONG THE ROAD AND TURN BACK TO ULUNDI PLAZA TAXI RANK USING THE SAME
12.22	FROM ULUNDI F PROCEED TO U PROCEED AND STORE LOADING LOADING ALON PENTECOSTAL	LUNDI 19 WITH P52 AND TURN RIGHT TO J CROSS MAPHOMA BRIDGE PASS MPOFAZ. 3 AND OFF LOADING ALONG THE ROAD PF 3 THE ROAD AND TURN LEFT PASS MPUNC CHURCH LOADING AND OFF LOADING ALC	N PRINCESS MAGOGO STREET AND TURN LEFT TO JOIN KING DINIZULU HIGHWAY OIN R34, PROCEED TO EMAKHOSINI RESERVE LOADING AND OFF LOADING ALONG THE NAA CRÈCHE PROCEED TO P47 AND TURN RIGHT TO DENNY DALTON PASS MDUMEZWENI ROCEED AND TURN RIGHT WITH PASS BUHLEBELANGA SCHOOL LOADING AND OFF GAMHLOPHE POLICE STATION LOADING AND OFF LOADING ALONG THE ROAD PASS NIG THE ROAD PROCEED WITH D 3142 LOADING AND OFF LOADING ALONG THE ROAD AND /E AND TURN BACK TO ULUNDI-PLAZA TAXI RANK USING THE SAME ROUTE.
12.23	FROM ULUNDI - PROCEED TO U OFF LOADING A PROCEED TO P	LUNDI 19 WITH R 66 TO JOIN R34 PASS EM LONG THE ROAD PROCEED WITH P432 TO 250,LOADING AND OFF LOADING ALONG TI	ANCE) DIN PRINCESS MAGOGO STREET AND TURN LEFT TO JOIN KING DINIZULU HIGHWAY, AND AKHOSINI RESERVE AND TURN LEFT TO BABANANGO RESERVE WITH P432 LOADING AND BABANAGO PASS KONINGSDAL FARM PROCEED AND CROSS MPEMBENI BRIDGE HE ROAD TURN RIGHT TO JOIN P48 PROCEED TO BABANANGO LOADING AND OFF LOADING TO BABANANGO TAXI RANK AND TURN BACK TO ULUNDI –PLAZA TAXI RANK USING THE
12.24	FROM ULUNDI-F TO JOIN P522,PI LOADING ALON- LEFT TO KWA-C LOADING AND C DAMBA RESER\ PROCEED TO K LOADING ALON-	ROCEED TO MADAKA RESERVE LOADING, S THE ROAD, PROCEED TO MAME RESERV EZA PROCEED TO PHANGODE RESERVE L IFF LOADING ALONG THE ROAD, PROCEEL /E LOADING AND OFF LOADING ALONG TH WA-BRUSH RESERVE LOADING AND OFF L	INCESS MAGOGO STREET AND TURN RIGHT TO JOIN KING DINIZULU HIGHWAY PROCEED AND OFF LOADING ALONG THE ROAD, PROCEED TO NDINDE RESERVE LOADING AND OFF (E, LOADING AND OFF LOADING ALONG THE ROAD PROCEED WITH P522\ R66 AND TURN .OADING AND OFF LOADING ALONG THE ROAD, PROCEED TO EZIMFABENI RESERVE, D TO DLABANE RESERVE LOADING AND OFF LOADING ALONG THE ROAD, PROCEED TO E ROAD, PROCEED TO NHLONGA RESERVE LOADING AND OFF LOADING ALONG THE ROAD, PROCEED TO E ROAD, PROCEED TO NHLONGA RESERVE LOADING AND OFF LOADING ALONG THE ROAD, OADING ALONG THE ROAD, TURN WITH D172 TO THULASIZWE RESERVE LOADING AND OFF IESERVE PROCEED TO P487 TURN RIGHT TO JOIN R34, TURN RIGHT AND PROCEED TO
12.25	FROM ULUNDI F		NCESS MAGOGO STREET AND TURN LEFT TO JOIN KING DINUZULU AND TURN LEFT TO CEED TO DUMANENI RESERVE LOADING AND OFFLOADING AND BACK THROUGH THE SAME





LGKZNG35-2023-NOV

REGION: ALL

 12.26
 KZPRERC2798304 - ULUNDI TO DUNDEE (LONG DISTANCE)

 FROM ULUNDI TAXI RANK TURN RIGHT TO JOIN PRINCESS MAGOGO AND TURN LEFT TO JOIN KING DINIZULU HIGHWAY JOIN R66, PROCEED TO ULUNDI19 AND TURN RIGHT TO JOIN R34 PROCEED AND TURN LEFT TO JOIN R33, TURU LEFT AND PROCEED WITH R33 TO DUNDEE AND TURN RIGHT TAXI RANK. OFFLOAD AND LOAD PASSENGERS BACK TO ULUNDI USING THE SAME ROUTE.

 12.27
 KZPRERC2798402 - ULUNDI TO LADYSMITH (LONG DISTANCE) FROM ULUNDI TAXI RANK TURN RIGHT TO JOIN PRINCESS MAGOGO STREET, TURN LEFT TO JOIN KING DINUZULU HIGHWAY, PROCEED TO ULUNDI 19 TURN RIGHT TO JOIN R34, PROCEED TO R33, PROCEED TO DUNDEE PROCEED TO R602, PROCEED TO N11 BECOMING NEWCASTLE ROAD, PROCEED TO LADYSMITH TAXI RANK ON QUEEN STREET OFF LOADING AND LOADING AND BACK TO ULUNDI USING THE SAME ROUTE.

	transport Department: Transport Province of KwaZulu-Natal		GAZETTE LGKZNG35-2023-NOV REGION: ALL		
1)	Application Number: APP0046428	2)	Gazette Number: LGKZNG35-2023-NOV		
3)	Applicant: SG SHANGASE ID NO. 5710230761081 Association: MAHLABATHINI-ULUNDI TRANS. ASSOCIATION	2) 4)	Applicant Address: P O BOX 913 ULUNDI 3838		
5)	Existing Licence Holder: NOT APPLICABLE ID NO. NOT APPLICABLE	6)	Existing Licence Holder Address: NOT APPLICABLE		
7)	Type of application: ADD AUTHORISATIONS/ROUTES	8)	Operating Licence Number: LGKZN0803000479		
9)	Vehicle Type: MINIBUS	10)	1 X 15 (SEATED) + 0 (STANDING)		
11)	Region: ZULULAND				
12.1	KZPRERC2797030 - ULUNDI TO MABEDLANA (LOCAL) FROM ULUNDI PLAZA TAXI RANK TURN RIGHT TO JOIN PRINCESS MAGC GUMEDE STREET WHICH BECOMES UMKHULUTSHANE STREET AND TU LOADING AND OFFLOADING ALONG THE ROAD, TURN RIGHT ON THE RE OFFLOADING ALONG THE ROAD AND TURN BACK TO ULUNDI PLAZA TAX	IRN TO JOIN ESERVOIR T	P734 ROAD TO NDLOVANE HIGH SCHOOL ROAD.GO STRAIGHT, ANKS TOWARDS MHLAHLANE RESERVE LOADING AND		
12.2	KZPRERC2797079 - ULUNDI TO MKHAZANA (LOCAL) KZPRERC2797079 - ULUNDI TO MKHAZANA (LOCAL) FROM ULUNDI PLAZA TAXI RANK TURN RIGHT TO JOIN PRINCESS MAGOGO CROSS KING DINIZULU STRAIGHT TO MKHAZANE LOADING AND OFF- LOADING ALONG THE ROAD STRAIGHT AND PASS MAQHINGA HIGH SCHOOL TURN RIGHT TOWARDS GODLUMKHONTO PRIMARY SCHOOL AND TURN BACK TOWARDS WHITE UMFOLOZI BRIDGE TOWARDS KWAMJIBHA RESERVE AND TURN BACK TO ULUNDI PLAZA TAXI RANK USING THE SAME ROUTE.				
12.3	KZPRERC2797128 - ULUNDI TO UNIT A (LOCAL) FROM ULUNDI PLAZA TAXI RANK TURN RIGHT TO JOIN PRINCESS MAGC MNYAMANA ROAD TURN LEFT TO JOIN MFOLOZI STREET AND TURN BA				
12.4	KZPRERC2797177 - ULUNDI TO UNIT C & D (LOCAL) FROM ULUNDI PLAZA TAXI RANK TURN RIGHT TO JOIN PRINCESS MAGC PASS UNIT C LOADING AND OFF LOADING ALONG THE ROAD PASS, PRI SECTION D AND TURN LEFT TO JOIN DR. DENNIS MADIDE STREET PROC THE ROAD TURN RIGHT TO JON F.T MDLALOSE STREET LOADING AND C USING THE SAME ROUTE.	NCE DABUL	AMANZI SCHOOL TURN RIGHT TO JOIN KING SHAKA STREET TO MEMTHONJANENI STREET LOADING AND OFF LOADING ALONG		
12.5	KZPRERC2797226 - ULUNDI TO MASHONA (LOCAL) FROM ULUNDI PLAZA TAXI RANK TURN RIGHT TO JOIN PRINCESS MAGC LOADING ALONG THE ROAD, PASS MAHLABATHINI PRIMARY SCHOOL TI PROCEED TO ST. FRANCIS HOSPITAL AND TURN BACK TO ULUNDI PLAZ	URN RIGHT	TO JOIN P702 LOADING AND OFF LOADING ALONG THE ROAD		
12.6	KZPRERC2797275 - ULUNDI TO NKONJENI (LOCAL) FROM ULUNDI PLAZA TAXI RANK TURN RIGHT TO JOIN PRINCESS MAGC JOIN P244IMAYIWANE-MASHONA JUNCTION TURN RIGHT WITH D1721 TC PROCEED TO KWAPHINDANGENE RESERVE LOADING AND OFF LOADIN LOADING ALONG THE ROAD, PROCEED WITH D1717 TO VEZUNYAWO AI RANK USING THE SAME ROUTE.	O NKONJEN IG ALONG TI	I HOSPITAL LOADING AND OFF LOADING ALONG THE ROAD HE ROAD, PROCEED TO KWANGILAZI STORE LOADING AND OFF		
12.7	KZPRERC2797324 - ULUNDI TO NHLAZATSHE (LOCAL) FROM ULUNDI PLAZA TAXI RANK TURN RIGHT TO JOIN PRINCESS MAGG LEFT WITH P244 PROCEED TO MHLAHLANE RESERVE LOADING AND OF NHLAZATSHE RESERVE LOADING AND OFF LOADING ALONG THE ROAD	F LOADING	ALONG THE ROAD, PASS THWASANE HIGH SCHOOL PROCEED TO		
12.8	KZPRERC2797373 - ULUNDI TO XOLO \ LOMO (LOCAL) KZPRERC2797373 - ULUNDI TO XOLO \ LOMO (LOCAL) FROM ULUNDI PLAZA TAXI RANK TURN RIGHT TO JOIN PRINCESS MAGOGO STREET AND TURN RIGHT TO JOIN KING DINIZULU HIGHWAY AND TURN RIGHT TO JOIN P702 PROCEED AND PASS MASHONA, PASS ST FRANSIS, PASS KWAVUTHELA RESERVE, LOADING AND OFF LOADING ALONG THE ROAD AND PROCEED TO XOLO LOADING AND OFF LOADING ALONG THE ROAD PROCEED TO ISPHIVA RESERVE/LOADING AND OFF LOADING ALONG THE ROAD AND TURN LEFT TO XASANA RESERVE LOADING AND OFF LOADING ALONG THE ROAD AND TURN BACK TO P702 PROCEED TO LOMO RESERVE LOADING AND OFF LOADING ALONG THE ROAD, PROCEED TO ISIPHIVA RESERVE LOADING ALONG THE ROAD PROCEED WITH P702 AND PASS LOMO CLINIC LOADING AND OFF LOADING ALONG THE ROAD AND TURN BACK TO P702 PROCEED WITHP702 LOADING AND OFF LOADING CLINIC LOADING AND OFF LOADING ALONG THE ROAD AND PASS MTHUNZIWOXOLO SCHOOL PROCEED WITHP702 LOADING AND OFF LOADING ALONG THE ROAD AND TURN BACK TO ULUNDI PLAZA TAXI RANK USING THE SAME ROUTE.				
12.9	KZPRERC2797422 - ULUNDI TO NTANDAKUWELA (LOCAL). FROM ULUNDI PLAZA TAXI RANK TURN RIGHT TO JOIN PRINCESS MAGC RIGHT TO JOIN P702 AND PROCEED TO NTANDAKUWELA RESERVE LOA RESERVE LOADING AND OFF LOADING ALONG THE ROAD, PROCEED TO ALONG THE ROAD AND TURN BACK TO ULUNDI –PLAZA TAXI RANK USIN	DING AND (SANGOYA	OFF LOADING ALONG THE ROAD, PROCEED TO MANEKWANE NE RESERVE LOADING AND OFF LOADING AND OFF LOADING		
12.10	KZPRERC2797471 - ULUNDI TO WELA (LOCAL) FROM ULUNDI-PLAZA TAXI RANK TURN RIGHT TO JOIN PRINCESS MAGC WITH P702 AND TURN RIGHT TO WELA RESERVE LOADING AND OFF LO/ WITH SAME ROUTE TO ULUNDI-PLAZA TAXI RANK.				
12.11	KZPRERC2797520 - ULUNDI TO ZONDELA (LOCAL) FROM ULUNDI – PLAZA TAXI RANK TURN LEFT TO JOIN PRINCESS MAGO JOIN KING MPANDE STREET, PASS KING MAGEBA PUBLIC SCHOOL AND				
12.12	JOIN KING MPANDE STREET, PASS KING MAGEBA PUBLIC SCHOOL AND BACK TO ULUNDI –PLAZA TAXI RANK WITH SAME ROUTE. KZPRERC2797569 - ULUNDI TO THOKOZA (LOCAL) FROM ULUNDI – PLAZA TAXI RANK TURN RIGHT TO JOIN PRINCESS MAGOGO STREET, AND TURN LEFT TO JOIN KING DINIZULU, TURN LEFT TO JOIN KING CETSHWAYO HIGHWAYIP700 TURN RIGHT TO WARDS THENGISANGAYE PRIMARY SCHOOL AND PASS THOKOZA STORE LOADING AND OFF LOADING ALONG THE ROAD PROCEED TO THOKOZA RESERVE AND RETURN BACK WITH SAME ROUTE TO ULUNDI-PLAZA TAXI RANK.				
12.13	KZPRERC2797618 - ULUNDI TO EZIHLABENI (LOCAL) FROM ULUNDI-PLAZA TAXI RANK TURN RIGHT TO JOIN PRINCESS MAGO JOIN KING CETSHWAYO/P700 PASS ONDINI MUSEUM TURN LEFT TO ND. ULUNDI PLAZA TAXI RANK WITH SAME ROUTE.	DGO STREE AYINI AND E	T AND TURN LEFT TO JOIN KING DINIZULU AND TURN LEFT TO ACK TO JOIN P700 TOWARDS EZIHLABENI RESERVE AND BACK TO		

		transport		GAZETTE
	Structure Addi	Department: Transport Province of KwaZulu-Natal		LGKZNG35-2023-NOV REGION: ALL
12.14	FROM ULUNDI - NQUNQE PRIMA THE ROAD AND TURN BACK TO DINDI RESERVE LOADING ALONG LOADING ALONG	RY SCHOOL, PASS MLABA TRIBAL AU TURN BACK TO P700 TURN LEFT TO K P700, TURN LEFT TO NTABANKULU RE: WITH P700 LOADING AND OFF LOADIN 3 THE ROAD AND TURN BACK TO P700 IFF LOADING ALONG THE ROAD AND T	N PRINCESS MAGOGO AND TURN LEFT TO JO HORITY SCHOOL, TURN LEFT TO NTILINGWE WATHUTHU, PROCEED TO NKONJANE LOADIN SERVE LOADING AND OFF LOADING ALONG TH IG ALONG THE ROAD, TURN RIGHT WITH D173 PROCEED AND PASS NHLUNGWANE HIGH SC URN BACK TO P700 TURN RIGHT WITH D1733	RESERVE LOADING AND OFF LOADING ALONG IG AND OFF LOADING ALONG THE ROAD, AND HE ROAD, TURN BACK TO P700 PROCEED TO 22 TO NJOMELWANE RESERVE LOADING AND OFF HOOL TURN LEFT TO ZILULUWANE RESERVE
12.15	FROM ULUNDI P LEFT TO KING C	16 - ULUNDI TO OKHUKHO (LOCAL) I AZA TAXI RANK TURN RIGHT TO JOIN ETSHWAYO\P700 PASS MGABABA RES DI PLAZA TAXI RANK USING THE SAME	ERVE LOADING AND OFF LOADING ALONG TH	T TO JOIN KING DINIZULU HIGHWAY AND TURN HE ROAD PROCEED TO OKHUKHO MINE AND TURN
12.16	FROM ULUNDI P TO DUMANENI F	RESERVE LOADING AND OFF LOADING	PRINCESS MAGOGO STREET AND TURN LEF ALONG THE ROAD PASS TSHENILOLWAZI SCH HOOL AND TURN BACK TO ULUNDI-PLAZA TA)	T TO KING CETSHWAYO\P700 AND TURN RIGHT HOOL PROCEED TO DUMANENI AND PASS XI RANK USING THE SAME ROUTE.
12.17	FROM ULUNDI-P KING CETSHWA	YO AND TURN LEFT WITH D1700 PROC	CESS MAGOGO STREET AND TURN LEFT TO	KING DINIZULU HIGHWAY AND TURN LEFT TO 5 PASS KWAGIJIMA STORE AND TURN BACK AND E SAME ROUTE.
12.18	FROM ULUNDI P HIGHWAY PROC LOADING AND C P52/R66 AND TU TO EZIMFABENI ROAD, PROCEEI LOADING ALONG THULASIZWE RE HOSPITAL AND	EED TO JOIN P522, PROCEED TO MAD/ IFF LOADING ALONG THE ROAD, PROC IRN LEFT WITH P487 TO KWACEZA PI RESERVE LOADING AND OFF LOADING D TO DAMBA RESERVE LOADING AND G THE ROAD, PROCEED TO KWA BRUSI SERVE LOADING AND OFF LOADING A	EED TO MAME RESERVE, LOADING AND OFF I ROCEED TO PHANGODE RESERVE LOADING A 3 ALONG THE ROAD, PROCEED TO DLABANE R OFF LOADING ALONG THE ROAD, PROCEED T I RESERVE LOADING AND OFF LOADING ALO LONG THE ROAD, PROCEED TO KWADUVELA	LONG THE ROAD, PROCEED TO NDINDE RESERVE LOADING ALONG THE ROAD PROCEED WITH ND OFF LOADIND ALONG THE ROAD, PROCEED RESERVE LOADING AND OFF LOADING ALONG THE O NHLONGA RESERVE LOADING AND OFF NG THE ROAD, TURN WITH D1722 TO
12.19	FROM ULUNDI-T LEFT TO JOIN P2 KWAMAHLEZA F TO JOIN P704,P OGODWENI RES TURN BACK WIT	244 AND PROCEED PASS NKONJENI A RESERVE AND TURN RIGHT TO JOIN 22 ROCEED AND PASS IDLEBE STORE AN SERVE PROCEED TO D1718 AND TURN	PRINCESS MAGOGO STREET AND TURN RIGH REA, AND PROCEED TO MHLAHLANE RESERV 92,PROCEED TO GOOO RESERVE, PROCEED D TURN RIGHT TO D1718, PASS IDLEBE SCHO I RIGHT WITH P704 PASS MWELASE PRIMARY	T TO JOIN KING DINIZULU HIGHWAY AND TURN E AND TURN RIGHT TO JOIN P704 PROCEED TO TO KWANGENETSHENI RESERVE AND TURN BACK JOL AND TURN RIGHT WITH 2293 PROCEED TO SCHOOL PROCEED TO MLOVU RESERVE AND LOADING ALONG THE ROAD AND TURN BACK TO
12.20	FROM ULUNDI P TO P522 PASS N ROAD PROCEE LOADING AND C	IDINDE RESERVE PROCEED PASS KW/ D PASS SONKESHANA PRIMARY SCHO DFF LOADING ALONG THE ROAD PROC	AMAME TURN LEFT WITH D1820 TO OSUTU RE OL LOADING AND OFF LOADING ALONG THE F EED AND PASS QUEEN KAMSWELI SCHOOL LO	HT TO JOIN KING DINIZULU HIGHWAY PROCEED ESERVE LOADING AND OFF LOADING ALONG THE ROAD ,PROCEED AND PASS OSUTHU SCHOOL DADING AND OFF LOADING ALONG THE ROAD BACK TO ULUNDI PLAZA TAXI RANK USING THE
12.21	FROM ULUNDI P TURN RIGHT TO LANDULWAZI PF	DOIN R34 LOADING AND OFF LOADING RIMARY SCHOOL AND PROCEED TO ES RIMARY SCHOOL LOADING AND OFF LO	JOIN PRINCESS MAGOGO STREET AND TURN ALONG THE ROAD PROCEED AND PASS MAK GODIPHOLA RESERVE LOADING AND OFF LC	I LEFT TO JOIN KING DINIZULU HIGHWAY AND (HOSINI RESERVE AND TURN RIGHT TO DADING ALONG THE ROAD, PROCEED AND PASS O ULUNDI PLAZA TAXI RANK USING THE SAME
12.22	FROM ULUNDI P PROCEED TO UI PROCEED AND (STORE LOADING LOADING ALONG PENTECOSTAL (LUNDI 19 WITH P52 AND TURN RIGHT T CROSS MAPHOMA BRIDGE PASS MPOI 3 AND OFF LOADING ALONG THE ROAI 3 THE ROAD AND TURN LEFT PASS MF CHURCH LOADING AND OFF LOADING	JOIN PRINCESS MAGOGO STREET AND TURN O JOIN R34, PROCEED TO EMAKHOSINI RESE FAZANA CRÈCHE PROCEED TO P47 AND TURN D PROCEED AND TURN RIGHT WITH PASS BUI- UNGAMHLOPHE POLICE STATION LOADING A	RVE LOADING AND OFF LOADING ALONG THE N RIGHT TO DENNY DALTON PASS MDUMEZWENI ILEBELANGA SCHOOL LOADING AND OFF ND OFF LOADING ALONG THE ROAD PASS ADING AND OFF LOADING ALONG THE ROAD AND
12.23	FROM ULUNDI – PROCEED TO UI OFF LOADING A PROCEED TO P2	LUNDI 19 WITH R 66 TO JOIN R34 PASS LONG THE ROAD PROCEED WITH P432 250,LOADING AND OFF LOADING ALON	O JOIN PRINCESS MAGOGO STREET AND TUR EMAKHOSINI RESERVE AND TURN LEFT TO TO BABANAGO PASS KONINGSDAL FARM PF G THE ROAD TURN RIGHT TO JOIN P48 PROCI	RN LEFT TO JOIN KING DINIZULU HIGHWAY, AND SABANANGO RESERVE WITH P432 LOADING AND ROCEED AND CROSS MPEMBENI BRIDGE EED TO BABANANGO LOADING AND OFF LOADING ACK TO ULUNDIPLAZA TAXI RANK USING THE
12.24	FROM ULUNDI-F TO JOIN P522,PF LOADING ALON(LEFT TO KWA-C LOADING AND C DAMBA RESERV PROCEED TO KI LOADING ALON(ROCEED TO MADAKA RESERVE LOADID 3 THE ROAD, PROCEED TO MAME RES EZA PROCEED TO PHANGODE RESER IFF LOADING ALONG THE ROAD, PROC IFE LOADING AND OFF LOADING ALONG WA-BRUSH RESERVE LOADING AND OI 3 THE ROAD, PROCEED TO KWADUVEI	I PRINCESS MAGOGO STREET AND TURN RIG NG AND OFF LOADING ALONG THE ROAD, PRC ERVE, LOADING AND OFF LOADING ALONG TH VE LOADING AND OFF LOADING ALONG THE R EED TO DLABANE RESERVE LOADING AND OF THE ROAD, PROCEED TO NHLONGA RESERV FF LOADING ALONG THE ROAD, TURN WITH D	HT TO JOIN KING DINIZULU HIGHWAY PROCEED DOCEED TO NDINDE RESERVE LOADING AND OFF HE ROAD PROCEED WITH P522\ R66 AND TURN ROAD, PROCEED TO EZIMFABENI RESERVE, FF LOADING ALONG THE ROAD, PROCEED TO TE LOADING ALONG THE ROAD, PROCEED TO TE LOADING AND OFF LOADING ALONG THE ROAD, 172 TO THULASIZWE RESERVE LOADING AND OFF I TO JOIN R34, TURN RIGHT AND PROCEED TO
12.25	FROM ULUNDI P	55 - ULUNDI TO DUMANENI (LOCAL) ILAZA TAX RANK TURN RIGHT TO JOIN SHWAYO P700 PASS ONDINI MUSEUM F	PRINCESS MAGOGO STREET AND TURN LEFT ROCEED TO DUMANENI RESERVE LOADING A	T TO JOIN KING DINUZULU AND TURN LEFT TO AND OFFLOADING AND BACK THROUGH THE SAME



GAZETTE

LGKZNG35-2023-NOV

REGION: ALL

 12.26
 KZPRERC2798304 - ULUNDI TO DUNDEE (LONG DISTANCE) FROM ULUNDI TAXI RANK TURN RIGHT TO JOIN PRINCESS MAGOGO AND TURN LEFT TO JOIN KING DINIZULU HIGHWAY JOIN R66, PROCEED TO ULUNDI19 AND TURN RIGHT TO JOIN R34 PROCEED AND TURN LEFT TO JOIN R33, TURN LEFT AND PROCEED WITH R33 TO DUNDEE AND TURN RIGHT TAXI RANK. OFFLOAD AND LOAD PASSENGERS BACK TO ULUNDI USING THE SAME ROUTE.

 12.27
 KZPRERC2798402 - ULUNDI TO LADYSMITH (LONG DISTANCE) FROM ULUNDI TAXI RANK TURN RIGHT TO JOIN PRINCESS MAGOGO STREET, TURN LEFT TO JOIN KING DINUZULU HIGHWAY, PROCEED TO ULUNDI 19 TURN RIGHT TO JOIN R34, PROCEED TO PROCED TO DUNDEE PROCEED TO R602, PROCEED TO N11 BECOMING NEWCASTLE ROAD, PROCEED TO LADYSMITH TAXI RANK ON QUEEN STREET OFF LOADING AND LOADING AND BACK TO ULUNDI USING THE SAME ROUTE.

2	Department: Transport Province of KwaZulu-Natal		LGKZNG3 REGION:	5-2023-NOV ALL			
			Constant Number LOKZNO25	2022 NOV			
1) 3)	Application Number: APP0098803 Applicant: MA SIBIYA ID NO. 7306220362085 Association: BABANANGO TAXI ASSOCIATION	2) 4)	Gazette Number: LGKZNG35-3 Applicant Address: P.O. BOX 626 MELMOTH	2023-NUV			
5)	Existing Licence Holder: NOT APPLICABLE ID NO. NOT APPLICABLE	6)	3835 Existing Licence Holder Addr NOT APPLICABLE	ess:			
7) 9)	Type of application: ADD AUTHORISATIONS/ROUTES Vehicle Type: MINIBUS	8) 10)	Operating Licence Number: L 1 X 15 (SEATED) + 0 (STANDII				
11)	Region: ZULULAND						
12.1	KZPRERC2726470 - DENNY DALTON TO EMPANGENI	KZPRERC2726470 - DENNY DALTON TO EMPANGENI					
	FROM DENNY DALTON RANK ALONG P573 PICK UP PASSENGERS, JOIN P573 AND PROCEED WITH P573, TURN LEFT TO R34 PROCEED AND PASS MELMOTH PROCEED AND TURN LEFT AT NKWALINI USING R34 TO EMPANGENI PROCEED AND TURN RIGHT TO A- RANK TAXI RANK IN EMPANGENI. DROP PASSENGERS, PICK PASSENGERS AND RETURN TO DENNY DALTON.						
12.2	KZPRERC2726715 - DENNY DALTON TO DUNDEE FROM DENNY DALTON RANK ALONG P573 PICK UP PASSENGERS, JOIN P573 AND PROCEED WITH P573, TURN RIGHT TO R34 AND TURN LEFT TO R33 PROCEED AND TURN LEFT TO R33 TOWARDS DUNDEE PASS BLOOD RIVER PROCEED TO DUNDEE AND TURN LEFT TO DUNDEE TAXI RANK. DROP						
12.3	PASSENGERS, PICK PASSENGERS AND RETURN TO DENNY DAL KZPRERC2727156 - DENNY DALTON TO MANDENI	ION.					
12.3	K2PRERC2/2/156 - DENNY DALION TO MANDENI FROM DENNY DALTON RANK ALONG P573 PICK UP PASSENGERS, JOIN P573 AND PROCEED WITH P573, TURN LEFT TO R34 PASS MELMOTH JOIN R60 PASS ESHOWE PROCEED AND TURN RIGHT TO R102 PASS GINGINDLOVU PROCEED AND TURN LEFT AND TURN RIGHT TO P415 TO MANDENI, TURN RIGHT PROCEED AND TURN LEFT AND TURN RIGHT TO MANDENI TAXI RANK. DROP PASSENGERS, PICK PASSENGERS AND RETURN TO DENNY DALTON.						
12.4	KZPRERC2727009 - DENNY DALTON TO PINETOWN						
	FROM DENNY DALTON RANK ALONG P573 PICK UP PASSENGER: BECOMES R66 PROCEED PASS GINGINDLOVU PROCEED TURN F JUNCTION AND TURN LEFT TO M13 PROCEED TURN RIGHT INTO STREET TAXI RANK DROP PASSENGERS, PICK PASSNGERS AND	RIGHT TO DOKODW	ENI PLAZA JOIN N2 PROCEED AND URN RIGHT INTO MOODIE STREET	TAKE N3 AT SPAGHETTI , TURN RIGHT INTO HILL			
12.5	KZPRERC2727058 - DENNY DALTON TO DURBAN						
	FROM DENNY DARTON RANK ALONG P573 PICK UP PASSENGERS, JOIN P573 AND PROCEED WITH P573,TURN LEFT TO R34 PASS MELMOTH R34 BECOMES R66 PROCEED PASS GINGINDLOVU PROCEED TURN RIGHT TO DOKODWENI PLAZA JOIN N2 LEFT TO BALLITO OFF RAMP RIGHT TO M4, PRINCE ALFRED, RIGHT INTO ORDINANCE, RIGHT INTO ALBERT INTO TEACHERS CENTRE TAXI RANK.						
	ALTERNATIVE:						
	A. N2, LEFT M41, LEFT M4, PRINCE ALFRED STREET, RIGHT INTO ORDINANCE ROAD, RIGHT INTO ALBERT STREET, INTO TAXI RANK AT TEACHERS' CENTRE AND RETURN ALONG THE SAME ROUTE. B. N2, P445, RIGHT M4 ROUTE TO PROCEED AS ABOVE. C. N2, LEFT N3 LEFT OLD DUTCH ROAD, BECOMING ALICE STREET, LEFT ALBERT STREET INTO TAXI RANK AT TEACHERS CENTRE AND RETURN						
12.6	ALONG THE SAME ROUTE. KZPRERC2727254 - DENNY DALTON TO NKANDLA						
12.0	FROM DENNY DALTON RANK ALONG P573 PICK UP PASSENGER: P226,LEFT INTO P50 PROCEED AND TURN RIGHT TO NKANDLA T. USING THE SAME ROUTE						
12.7	KZPRERC2726960 - DENNY DALTON TO VRYHEID						
	FROM DENNY DALTON RANK ALONG P573 PICK UP PASSENGER: STREET AND RIGHT TO KERK STREET AND LEFT TO VRYHEID PL DALTON USING THE SAME ROUTE IN REVERSE.	s, Join P573 and F Aza taxi rank df	ROCEED WITH P573, TURN RIGHT ⁻ OP PASSENGERS, PICK PASSENGI	TO R34 PROCEED INTO OOS ERS AND RETURN TO DENNY			
12.8	KZPRERC2726617 - DENNY DALTON TO MELMOTH FROM DENNY DALTON RANK ALONG P573 PICK UP PASSENGERS, JOIN P573 AND PROCEED WITH P573, TURN LEFT TO R34 TURN LEFT TO VICTORIA STREET AND LEFT TO MELMOTH TAXI RANK. DROP PASSENGERS, PICK PASSENGERS AND RETURN TO DENNY DALTON USING THE SAME ROUTE IN						
2.9	REVERSE. KZPRERC2726568 - DENNY DALTON TO NQUTHU						
	FROM DENNY DALTON TO NUTHU FROM DENNY DALTON RANK ALONG P573 PICK UP PASSENGERS, JOIN P573 AND PROCEED WITH P573,TURN LEFT TO R34 AND TURN R PROCEED USING R6B TO NOUTHU AND TURN RIGHT TO MANZOLWANDLE ROAD AND TURN LEFT TO NOUTHU TAXI RANK DROP PASSEN PICK PASSENGERS TO DENNY DALTON USING THE SAME ROUTE.						
2.10	KZPRERC2726421 - DENNY DALTON TO JOHANNESBURG						
	FROM DENNY DALTON RANK ALONG P573 PICK UP PASSENGER: LEFT TO R33 TURN LEFT AGAIN USING R33, TURN RIGHT TO JOIN PASS VOLKRUST TAKE R23 PASS STANDERTON PASS BALFOUR STREET, VON WIELLIGH STREET, PLEIN STREET RANK DROP PA REVERSE.	N R34 AT BLOODRI TAKE N3 LN HEIDE	ER PASS UTRECHT PROCEED AND LBERG, TAKE M2 OFF RAMP TO HA	TURN RIGHT TO JOIN N11 RROW ROAD, ANDERSON			
12.11	KZPRERC2726519 - DENNY DALTON TO ULUNDI						
	FROM DENNY DALTON RANK ALONG P573 PICK UP PASSENGER						

		transport Department: Transport Province of KwaZulu-Natal	GAZETTE LGKZNG35-2023-NOV REGION: ALL		
12.12	.12 KZPRERC2726862 - DENNY DALTON TO KWEYEZULU				
	FROM DENNY DALTON RANK ALONG P573 PICK UP PASSENGERS, JOIN P573 AND PROCEED WITH P573, TURN LEFT TO R34 AND TURN RIGHT INTO R34 TURN RIGHT TO P250 PICK AND DROP KWAMEHLOMANE PROCEED AND TURN LEFT NEXT TO HLUNGULWANE PRIMARY SCHOOL PROCEED WITH THE UNNAMED GRAVEL ROAD AND PICK PASSENGERS NEXT TO MUZIWENGQONDO SECONDARY SCHOOL PROCEED PICK AND DROP NEXT TO JONGIMFUNDO PRIMARY AND TURN BACK USING THE SAME ROAD TO DENNY DALTON.				
12.13	KZPRERC2726225 - DENNY DALTON TO ULUNDI VIA MBAMBO FROM DENNY DALTON RANK ALONG P573 PICK UP PASSENGERS, JOIN P573 AND PROCEED WITH P573, TURN LEFT TO R34 AND TURN LEFT INTO UNNAMED GRAVEL ROAD LEADING TO MBAMBO PICK AND DROP AT ESIGODIPHOLA, PICK AND DROP NEXT TO LWANDULAWAZI PRIMARY SCHOOL PICK AND DROP AT KWA MBAMBO STORE PROCEED CROSS MPEMBENI RIVER PROCEED AND TURN BACK AT THE END OF KWA MBAMBO USING THE SAME GRAVEL ROAD, TURN LEFT TO R34 TURN LEFT TO R66 BECOMING KING DINUZULU STREET TURN LEFT TO PRINCESS MAGOGO STREET TURN LEFT TO ULUNDI TAXI RANK. DROP PASSENGERS AND PICK PASSENGERS RETURN TO DENNY DALTON USING THE SAME ROUTE.				
12.14 KZPRERC2726813 - DENNY DALTON TO MPUNGAMHLOPHE		13 - DENNY DALTON TO MPUNGAMHLOPHE			
	MPUNGAMHLOP		GERS, JOIN P573 AND PROCEED WITH P573, TURN RIGHT TO P705 PICK AND DROP NEAR CEED WITH P705 TO PICK AND DROP AT DRAAIHOEK AND TURN BACK USING THE SAME		
12.15	KZPRERC2726764 - DENNY DALTON TO ENKAMPANE. FROM DENNY DALTON TAXI RANK ALONG P573 PICK AND DROP PASSENGERS ALONG P573 PROCEED AND TURN RIGHT TO P705 TURN RIGHT TO AN UNNAMED GRAVEL ROAD LEADING TO ENKAMPANE PICK AND DROP ALONG THE ROAD AND TURN BACK AFTER BUHLEBELANGA PRIMARY SCHOOL AND RETURN TO DENNY DARTON TAXI RANK USING THE SAME ROUTE.				
12.16	KZPRERC272720	05 - DENNY DALTON TO EZIBOMVU			
	TAKE THE RIGH		OP PASSENGERS ALONG THE ROAD TURN RIGHT TO P705, WHERE THE ROAD CURVES ICK AND DROP NEXT TO EZIBINDIN PRIMARY SCHOOL PROCEED WITH THE ROAD AND AXI RANK USING THE SAME ROUTE.		

		transport		GAZETTE		
2		Department:				
2		Transport		REGION: ALL		
	SUIL	Province of KwaZulu-Natal				
1)	••	nber: APP0142983	2)	Gazette Number: LGKZNG35-2023-NOV		
3)	Applicant: MH Z ID NO. 73062354 Association: MA		4)	Applicant Address: P O BOX 1160 ULUNDI 3838		
5)	Existing Licence ID NO. NOT APP	B Holder: NOT APPLICABLE LICABLE	6)	Existing Licence Holder Address: NOT APPLICABLE		
7)	Type of applicat	ion: ADD AUTHORISATIONS/ROUTES	8)	Operating Licence Number: LGKZN0803000322		
9)	Vehicle Type: M		10)	1 X 15 (SEATED) + 0 (STANDING)		
11)	Region: ZULULA					
12.1	KZPRERC2797030 - ULUNDI TO MABEDLANA (LOCAL) FROM ULUNDI PLAZA TAXI RANK TURN RIGHT TO JOIN PRINCESS MAGOGO CROSS KING DINIZULU GO STRAIGHT AND TURN LEFT WITH INKOSI GUMEDE STREET WHICH BECOMES UMKHULUTSHANE STREET AND TURN TO JOIN P734 ROAD TO NDLOVANE HIGH SCHOOL ROAD.GO STRAIGHT, LOADING AND OFFLOADING ALONG THE ROAD, TURN RIGHT ON THE RESERVOIR TANKS TOWARDS MHLAHLANE RESERVE LOADING AND OFFLOADING ALONG THE ROAD AND TURN BACK TO ULUNDI PLAZA TAXI RANK USING THE SAME ROUTE.					
12.2	KZPRERC2797079 - ULUNDI TO MKHAZANA (LOCAL) FROM ULUNDI PLAZA TAXI RANK TURN RIGHT TO JOIN PRINCESS MAGOGO CROSS KING DINIZULU STRAIGHT TO MKHAZANE LOADING AND OFF- LOADING ALONG THE ROAD STRAIGHT AND PASS MAQHINGA HIGH SCHOOL TURN RIGHT TOWARDS GODLUMKHONTO PRIMARY SCHOOL AND TURN BACK TOWARDS WHITE UMFOLOZI BRIDGE TOWARDS KWAMJIBHA RESERVE AND TURN BACK TO ULUNDI PLAZA TAXI RANK USING THE SAME ROUTE.					
12.3	FROM ULUNDI P	28 - ULUNDI TO UNIT A (LOCAL) LAZA TAXI RANK TURN RIGHT TO JOIN PRINCESS MAG AD TURN LEFT TO JOIN MFOLOZI STREET AND TURN B	GOGO AND TU ACK TO ULUN	IRN LEFT TO JOIN KING DINIZULU STREET, TURN LEFT TO JOIN IDI PLAZA TAXI RANK USING THE SAME ROUTE.		
12.4	KZPRERC2797177 - ULUNDI TO UNIT C & D (LOCAL) FROM ULUNDI PLAZA TAXI RANK TURN RIGHT TO JOIN PRINCESS MAGOGO STREET AND TURN LEFT JOIN KING ZWELITHINI STREET PROCEED AND PASS UNIT C LOADING AND OFF LOADING ALONG THE ROAD PASS, PRINCE DABULAMANZI SCHOOL TURN RIGHT TO JOIN KING SHAKA STREET TO SECTION D AND TURN LEFT TO JOIN DR. DENNIS MADIDE STREET PROCEEDING TO EMTHONJANENI STREET LOADING AND OFF LOADING ALONG THE ROAD TURN RIGHT TO JON F.T MDLALOSE STREET LOADING AND OFF LOADING ALONG THE ROAD. TURN BACK TO ULUNDI PLAZA TAXI RANK USING THE SAME ROUTE.					
12.5	FROM ULUNDI P LOADING ALONG	IZPRERC2797226 - ULUNDI TO MASHONA (LOCAL) ROM ULUNDI PLAZA TAXI RANK TURN RIGHT TO JOIN PRINCESS MAGOGO AND TURN RIGHT TO JOIN KING DINIZULU ROAD LOADING AND OFF OADING ALONG THE ROAD, PASS MAHLABATHINI PRIMARY SCHOOL TURN RIGHT TO JOIN P702 LOADING AND OFF LOADING ALONG THE ROAD ROCEED TO ST. FRANCIS HOSPITAL AND TURN BACK TO ULUNDI PLAZA TAX RANK USING THE SAME ROUTE.				
12.6	KZPRERC2797275 - ULUNDI TO NKONJENI (LOCAL) FROM ULUNDI PLAZA TAXI RANK TURN RIGHT TO JOIN PRINCESS MAGOGO STREET AND TURN RIGHT TO JOIN KING DINIZULU AND TURN LEFT TO JOIN PZ44MAYIWANE-MASHONA JUNCTION TURN RIGHT WITH D1721 TO NKONJENI HOSPITAL LOADING AND OFF LOADING ALONG THE ROAD PROCEED TO KWAPHINDANGENE RESERVE LOADING AND OFF LOADING ALONG THE ROAD, PROCEED TO KWANGILAZI STORE LOADING AND OFF LOADING ALONG THE ROAD, PROCEED WITH D1717 TO VEZUNYAWO AND NOMDIYA AND TURN RIGHT WITH P244 BACK TO ULUNDI PLAZA TAXI RANK USING THE SAME ROUTE.					
12.7	KZPRERC2797324 - ULUNDI TO NHLAZATSHE (LOCAL) FROM ULUNDI PLAZA TAXI, RANK TURN RIGHT TO JOIN PRINCESS MAGOGO STREET AND TURN RIGHT TO JOIN KING DINIZULU STREET AND TURN LEFT WITH P244 PROCEED TO MHLAHLANE RESERVE LOADING AND OFF LOADING ALONG THE ROAD, PASS THWASANE HIGH SCHOOL PROCEED TO NHLAZATSHE RESERVE LOADING AND OFF LOADING ALONG THE ROAD AND TURN BACK TO ULUNDI PLAZA TAXI, RANK USING THE SAME ROUTES.					
12.8	KZPRERC2797373 - ULUNDI TO XOLO \ LOMO (LOCAL) FROM ULUNDI PLAZA TAXI RANK TURN RIGHT TO JOIN PRINCESS MAGOGO STREET AND TURN RIGHT TO JOIN KING DINIZULU HIGHWAY AND TURN RIGHT TO JOIN P702 PROCEED AND PASS MASHONA, PASS ST FRANSIS, PASS KWAVUTHELA RESERVE, LOADING AND OFF LOADING ALONG THE ROAD AND PROCEED TO XOLO LOADING AND OFF LOADING ALONG THE ROAD PROCEED TO ISPHIVA RESERVEL LOADING AND OFF LOADING ALONG THE ALONG THE ROAD AND TURN LEFT TO XASANA RESERVE LOADING AND OFF LOADING ALONG THE ROAD AND TURN BACK TO P702 PROCEED TO LOMO RESERVE LOADING AND OFF LOADING ALONG THE ROAD ,PROCEED TO ISIPHIVA RESERVE LOADING ALONG THE ROAD PROCEED WITH P702 AND PASS LOMO CLINIC LOADING AND OFF LOADING ALONG THE ROAD AND PROSED TO STHUNA RESERVE LOADING ALONG THE ROAD WITHP702 LOADING AND OFF LOADING ALONG THE ROAD AND FFL LOADING ALONG THE ROAD AND PASS MTHUNZIWOXOLO SCHOOL PROCEED WITHP702 LOADING AND OFF LOADING THE ROAD AND TURN BACK TO ULUNDI PLAZA TAXI RANK USING THE SAME ROUTE.					
12.9	KZPRERC2797422 - ULUNDI TO NTANDAKUWELA (LOCAL). FROM ULUNDI PLAZA TAXI RANK TURN RIGHT TO JOIN PRINCESS MAGOGO STREET AND TURN RIGHT TO JOIN KING DINIZULU HIGHWAY, TURN RIGHT TO JOIN P702 AND PROCEED TO NTANDAKUWELA RESERVE LOADING AND OFF LOADING ALONG THE ROAD, PROCEED TO MANEKWANE RESERVE LOADING AND OFF LOADING ALONG THE ROAD, PROCEED TO SANGOYANE RESERVE LOADING AND OFF LOADING AND OFF LOADING ALONG THE ROAD AND TURN BACK TO ULUNDI –PLAZA TAXI RANK USING THE SAME ROUTE.					
12.10	KZPRERC2797471 - ULUNDI TO WELA (LOCAL) FROM ULUNDI-PLAZA TAXI RANK TURN RIGHT TO JOIN PRINCESS MAGOOGO STREET AND TURN RIGHT TO JOIN KING DINIZULU AND TURN RIGHT WITH PTOZ AND TURN RIGHT TO WELA RESERVE LOADING AND OFF LOADING ALONG THE ROAD, PASS WELA PRIMARY SCHOOL AND TURN BACK WITH SAME ROUTE TO ULUNDI-PLAZA TAXI RANK.					
12.11	FROM ULUNDI -	20 - ULUNDI TO ZONDELA (LOCAL) PLAZA TAXI RANK TURN LEFT TO JOIN PRINCESS MAC IDE STREET, PASS KING MAGEBA PUBLIC SCHOOL AN		JRN LEFT TO JOIN KING ZWELITHINI ROAD, AND TURN RIGHT TO LUNDI –PLAZA TAXI RANK WITH SAME ROUTE.		
12.12	KZPRERC2797569 - ULUNDI TO THOKOZA (LOCAL) FROM ULUNDI – PLAZA TAXI RANK TURN RIGHT TO JOIN PRINCESS MAGOGO STREET, AND TURN LEFT TO JOIN KING DINIZULU, TURN LEFT TO JOIN KING CETSHWAYO HIGHWAY\P700 TURN RIGHT TOWARDS THENGISANGAYE PRIMARY SCHOOL AND PASS THOKOZA STORE LOADING AND OFF LOADING ALONG THE ROAD PROCEED TO THOKOZA RESERVE AND RETURN BACK WITH SAME ROUTE TO ULUNDI-PLAZA TAXI RANK.					
12.13	FROM ULUNDI-P JOIN KING CETS			T AND TURN LEFT TO JOIN KING DINIZULU AND TURN LEFT TO ACK TO JOIN P700 TOWARDS EZIHLABENI RESERVE AND BACK TO		

		transport Department: Transport Province of KwaZulu-Natal	GAZETTE LGKZNG35-2023-NOV REGION: ALL
12.14	FROM ULUNDI - NQUNQE PRIMA THE ROAD AND TURN BACK TO DINDI RESERVE LOADING ALONG LOADING AND C LOADING ALONG	RY SCHOOL, PASS MLABA TRIBAL AUTHORI TURN BACK TO P700 TURN LEFT TO KWATHI 7700, TURN LEFT TO NTABANKULU RESERVE WITH P700 LOADING AND OFF LOADING ALO 5 THE ROAD AND TURN BACK TO P700 PROC FF LOADING ALONG THE ROAD AND TURN B	NCESS MAGOGO AND TURN LEFT TO JOIN KING CETSHWAYO HIGHWAY \P700 PASS TY SCHOOL, TURN LEFT TO NTILINGWE RESERVE LOADING AND OFF LOADING ALONG UTHU, PROCEED TO NKONJANE LOADING AND OFF LOADING ALONG THE ROAD, AND E LOADING AND OFF LOADING ALONG THE ROAD. TURN BACK TO P700 PROCEED TO NG THE ROAD, TURN RIGHT WITH D1702 TO NJOMELWANE RESERVE LOADING AND OFF EED AND PASS NHLINGWANE HIGH SCHOOL TURN LEFT TO ZILUWANE RESERVE JACK TO P700 TURN RIGHT WITH D1733 TO NOULWANE RESERVE LOADING AND OFF IND TURN LEFT WITH HLUSHWANA PRIMARY SCHOOL TO BHEKIMBAZO RESERVE AND E.
12.15	FROM ULUNDI P LEFT TO KING C		CESS MAGOGO STREET, AND TURN LEFT TO JOIN KING DINIZULU HIGHWAY AND TURN LOADING AND OFF LOADING ALONG THE ROAD PROCEED TO OKHUKHO MINE AND TURN E.
12.16	FROM ULUNDI P TO DUMANENI R	ESERVE LOADING AND OFF LOADING ALON	CESS MAGOGO STREET AND TURN LEFT TO KING CETSHWAYO\P700 AND TURN RIGHT G THE ROAD PASS TSHENILOLWAZI SCHOOL PROCEED TO DUMANENI AND PASS AND TURN BACK TO ULUNDI-PLAZA TAXI RANK USING THE SAME ROUTE.
12.17	FROM ULUNDI-P KING CETSHWA	YO AND TURN LEFT WITH D1700 PROCEED T	MAGOGO STREET AND TURN LEFT TO KING DINIZULU HIGHWAY AND TURN LEFT TO TO HLOPHEKHULU TURN RIGHT TO D1715 PASS KWAGIJIMA STORE AND TURN BACK AND TO ULUNDI-PLAZA TAXI RANK USING THE SAME ROUTE.
12.18	FROM ULUNDI P HIGHWAY PROC LOADING AND C P52/R66 AND TU TO EZIMFABENI ROAD, PROCEEI LOADING ALONG THULASIZWE RE HOSPITAL AND	EED TO JOIN P522, PROCEED TO MADAKA R FF LOADING ALONG THE ROAD, PROCEED T RN LEFT WITH P487 TO KWACEZA PROCEL RESERVE LOADING AND OFF LOADING ALO D TO DAMBA RESERVE LOADING AND OFF L G THE ROAD, PROCEED TO KWA BRUSH RES SERVE LOADING AND OFF LOADING ALONG	T TO JOIN PRINCESS MAGOGO STREET AND TURN RIGHT TO JOIN KING DINUZULU ESERVE LOADING AND OFF LOADING ALONG THE ROAD, PROCEED TO NDINDE RESERVE TO MAME RESERVE, LOADING AND OFF LOADING ALONG THE ROAD PROCEED WITH ED TO PHANGODE RESERVE LOADING AND OFF LOADIND ALONG THE ROAD, PROCEED NG THE ROAD,PROCEED TO DLABANE RESERVE LOADING AND OFF LOADING AND OFF CADING ALONG THE ROAD, PROCEED TO NHLONGA RESERVE LOADING AND OFF ERVE LOADING AND OFF LOADING ALONG THE ROAD, PROCEED TO THE ROAD, PROCEED TO KWADUVELA RESERVE, AND TURN WITH D1722 TO THE ROAD, PROCEED TO KWADUVELA RESERVE, AND TURN LEFT TO THULASIZWE TO MPHONGOZINI SCHOOL LOADING AND OFF LOADING ALONG THE ROAD AND BACK TO
12.19	FROM ULUNDI-T LEFT TO JOIN P2 KWAMAHLEZA R TO JOIN P704,P OGODWENI RES TURN BACK WIT	244 AND PROCEED PASS NKONJENI AREA, A LESERVE AND TURN RIGHT TO JOIN 2292,PR ROCEED AND PASS IDLEBE STORE AND TUR LERVE PROCEED TO D1718 AND TURN RIGH	ESS MAGOGO STREET AND TURN RIGHT TO JOIN KING DINIZULU HIGHWAY AND TURN NND PROCEED TO MHLAHLANE RESERVE AND TURN RIGHT TO JOIN P704 PROCEED TO OCEED TO GOQO RESERVE, PROCEED TO KWANGENETSHENI RESERVE AND TURN BACK NI RIGHT TO D1718, PASS IDLEBE SCHOOL AND TURN RIGHT WITH 223 PROCEED TO IT WITH P704 PASS MWELASE PRIMARY SCHOOL PROCEED TO MLOVU RESERVE AND TETEMU RESERVE LOADING AND OFF LOADING ALONG THE ROAD AND TURN BACK TO
12.20	FROM ULUNDI P TO P522 PASS N ROAD PROCEE LOADING AND C	DINDE RESERVE PROCEED PASS KWAMAMI D PASS SONKESHANA PRIMARY SCHOOL LC FF LOADING ALONG THE ROAD PROCEED A	CESS MAGOGO STREET AND TURN RIGHT TO JOIN KING DINIZULU HIGHWAY PROCEED E TURN LEFT WITH D1820 TO OSUTU RESERVE LOADING AND OFF LOADING ALONG THE DADING AND OFF LOADING ALONG THE ROAD ,PROCEED AND PASS OSUTHU SCHOOL ND PASS QUEEN KAMSWELI SCHOOL LOADING AND OFF LOADING ALONG THE ROAD OADING ALONG THE ROAD AND TURN BACK TO ULUNDI PLAZA TAXI RANK USING THE
12.21	FROM ULUNDI P TURN RIGHT TO LANDULWAZI PF	JOIN R34 LOADING AND OFF LOADING ALON RIMARY SCHOOL AND PROCEED TO ESIGOD RIMARY SCHOOL LOADING AND OFF LOADIN	PRINCESS MAGOGO STREET AND TURN LEFT TO JOIN KING DINIZULU HIGHWAY AND NG THE ROAD PROCEED AND PASS MAKHOSINI RESERVE AND TURN RIGHT TO IPHOLA RESERVE LOADING AND OFF LOADING ALONG THE ROAD, PROCEED AND PASS G ALONG THE ROAD AND TURN BACK TO ULUNDI PLAZA TAXI RANK USING THE SAME
12.22	FROM ULUNDI P PROCEED TO UI PROCEED AND (STORE LOADING LOADING ALONG PENTECOSTAL (LUNDI 19 WITH P52 AND TURN RIGHT TO JOI CROSS MAPHOMA BRIDGE PASS MPOFAZAN § AND OFF LOADING ALONG THE ROAD PRO § THE ROAD AND TURN LEFT PASS MPUNGA CHURCH LOADING AND OFF LOADING ALON:	PRINCESS MAGOGO STREET AND TURN LEFT TO JOIN KING DINIZULU HIGHWAY N R34, PROCEED TO EMAKHOSINI RESERVE LOADING AND OFF LOADING ALONG THE IA CRÈCHE PROCEED TO P47 AND TURN RICHT TO DENNY DALTON PASS MDUMEZWENI CEED AND TURN RIGHT WITH PASS BUHLEBELANGA SCHOOL LOADING AND OFF MHLOPHE POLICE STATION LOADING AND OFF LOADING ALONG THE ROAD PASS G THE ROAD PROCEED WITH D 3142 LOADING AND GTF LOADING ALONG THE ROAD PAS AND TURN BACK TO ULUNDI-PLAZA TAXI RANK USING THE SAME ROUTE.
12.23	FROM ULUNDI – PROCEED TO UI OFF LOADING A PROCEED TO P2	LUNDI 19 WITH R 66 TO JOIN R34 PASS EMAP LONG THE ROAD PROCEED WITH P432 TO B 250,LOADING AND OFF LOADING ALONG THE	CE) N PRINCESS MAGOGO STREET AND TURN LEFT TO JOIN KING DINIZULU HIGHWAY, AND KHOSINI RESERVE AND TURN LEFT TO BABANANGO RESERVE WITH P432 LOADING AND ABANAGO PASS KONINGSDAL FARM PROCEED AND CROSS MPEMBENI BRIDGE E ROAD TURN RIGHT TO JOIN P48 PROCEED TO BABANANGO LOADING AND OFF LOADING D BABANANGO TAXI RANK AND TURN BACK TO ULUNDI –PLAZA TAXI RANK USING THE
12.24	KZPRERC279814 FROM ULUNDI-P TO JOIN P522,PF LOADING ALONG LEFT TO KWA-C LOADING AND C DAMBA RESERV PROCEED TO KN LOADING ALONG	ROCEED TO MADAKA RESERVE LOADING AN 5 THE ROAD, PROCEED TO MAME RESERVE EZA PROCEED TO PHANGODE RESERVE LO. FF LOADING ALONG THE ROAD, PROCEED T E LOADING AND OFF LOADING AND OFF LO. WA-BRUSH RESERVE LOADING AND OFF LO.	CESS MAGOGO STREET AND TURN RIGHT TO JOIN KING DINIZULU HIGHWAY PROCEED ID OFF LOADING ALONG THE ROAD, PROCEED TO NDINDE RESERVE LOADING AND OFF LOADING AND OFF LOADING ALONG THE ROAD PROCEED WITH P522 R66 AND TURN ADING AND OFF LOADING ALONG THE ROAD, PROCEED TO EZIMFABENI RESERVE TO DLABANE RESERVE LOADING AND OFF LOADING ALONG THE ROAD, PROCEED TO ROAD, PROCEED TO NHLONGA RESERVE LOADING AND OFF LOADING ALONG THE ROAD, ADING ALONG THE ROAD, TURN WITH D172 TO THULASIZWE RESERVE LOADING AND OFF SERVE PROCEED TO P487 TURN RIGHT TO JOIN R34, TURN RIGHT AND PROCEED TO
12.25	KZPRERC279825 FROM ULUNDI P	55 - ULUNDI TO DUMANENI (LOCAL) LAZA TAX RANK TURN RIGHT TO JOIN PRINC	CESS MAGOGO STREET AND TURN LEFT TO JOIN KING DINUZULU AND TURN LEFT TO EED TO DUMANENI RESERVE LOADING AND OFFLOADING AND BACK THROUGH THE SAME





LGKZNG35-2023-NOV

REGION: ALL

 12.26
 KZPRERC2798304 - ULUNDI TO DUNDEE (LONG DISTANCE)

 FROM ULUNDI TAXI RANK TURN RIGHT TO JOIN PRINCESS MAGOGO AND TURN LEFT TO JOIN KING DINIZULU HIGHWAY JOIN R66, PROCEED TO ULUNDI19 AND TURN RIGHT TO JOIN R34 PROCEED AND TURN LEFT TO JOIN R33, TURU LEFT AND PROCEED WITH R33 TO DUNDEE AND TURN RIGHT TAXI RANK. OFFLOAD AND LOAD PASSENGERS BACK TO ULUNDI USING THE SAME ROUTE.

 12.27
 KZPRERC2798402 - ULUNDI TO LADYSMITH (LONG DISTANCE) FROM ULUNDI TAXI RANK TURN RIGHT TO JOIN PRINCESS MAGOGO STREET, TURN LEFT TO JOIN KING DINUZULU HIGHWAY, PROCEED TO ULUNDI 19 TURN RIGHT TO JOIN R34, PROCEED TO R33, PROCEED TO DUNDEE PROCEED TO R602, PROCEED TO N11 BECOMING NEWCASTLE ROAD, PROCEED TO LADYSMITH TAXI RANK ON QUEEN STREET OFF LOADING AND LOADING AND BACK TO ULUNDI USING THE SAME ROUTE.

	transport Department: Transport Province of KwaZulu-Natal		GAZETTE LGKZNG35-2023-NOV REGION: ALL
1)	Application Number: APP0158943	2)	Gazette Number: LGKZNG35-2023-NOV
3)	Applicant: MS NDWANDWE ID NO. 7505065628084 Association: MAHLABATHINI-ULUNDI TRANS. ASSOCIATION	4)	Applicant Address: P.O BOX 284 CEZA 3866
5)	Existing Licence Holder: NOT APPLICABLE ID NO. NOT APPLICABLE	6)	Existing Licence Holder Address: NOT APPLICABLE
7)	Type of application: ADD AUTHORISATIONS/ROUTES	8)	Operating Licence Number: LGKZN0803001504
9)	Vehicle Type: MINIBUS	10)	1 X 15 (SEATED) + 0 (STANDING)
11)	Region: ZULULAND		
12.1	2206YH11008Z10051912 - ULUNDI TO JOHANNESBURG FROM ULUNDI PLAZA TAXI RANK JOIN PRINCESS MAGOGO ROAD ANI PASSING VOLKRUST AND JOIN N3 NORTH AND TURN LEFT INTO VOSI EAST TURNING INTO RISSIK STREET PROCEED AND TURN RIGHT INT TAXI RANK, OFF-LOAD AND LOAD. RETURN TO ULUNDI PLAZA TAXI R	LOORUS TAXI	RANK, OFFLOAD AND REJOIN N3 NORTH. JOIN M1 NORTH INTO M2 S STREET AND TURN LEFT INTO WANDERERS STREET, PARK CITY

CONTINUES ON PAGE 258 OF BOOK 3

Printed by and obtainable from the Government Printer, Bosman Street, Private Bag X85, Pretoria, 0001. Contact Centre Tel: 012-748 6200. eMail: info.egazette@gpw.gov.za Publications: Tel: (012) 748 6053, 748 6061, 748 6065



KwaZulu-Natal Province KwaZulu-Natal Provinsie

ISIFUNDAZWE SAKWAZULU-NATALI

Provincial Gazette • Provinsiale Koerant • Igazethi Yesifundazwe

(Registered at the post office as a newspaper) • (As 'n nuusblad by die poskantoor geregistreer) (Irejistiwee njengephephandaba eposihhovisi)

Vol: 18


submitted for publication purposes

PIETERMARITZBURG 4 JANUARY 2024

4 JANUARIE 2024

No: 2640

Part 3 of 3



a

1	transport					
2	Transport Province of KwaZulu-Natal		LGKZNG35-2023-NOV REGION: ALL			
1)	Application Number: APP0160084	2)	Gazette Number: LGKZNG35-2023-NOV			
3)	Applicant: TB ZULU ID NO. 6601220590086 Association: MAHLABATHINI-ULUNDI TRANS. ASSOCIATION	4)	Applicant Address: P O BOX 421 CEZA 3866			
5)	Existing Licence Holder: QZ ZULU ID NO. 6204245344082	6)	Existing Licence Holder Address: P O BOX 421 CEZA 3866			
7)	Type of application: DECEASED TRANSFER AND NEW OPERATING LICENCE	8)	Operating Licence Number: LGKZN0803000845			
9)	Vehicle Type: MINIBUS	10)	1 X 15 (SEATED) + 0 (STANDING)			
11)	Region: ZULULAND					
12.1	2206YH21004R10051909 - ULUNDI TO DURBAN FROM ULUNDI PLAZA TAXI RANK JOIN PRINCESS MAGOGO ROAD AND JC STRAIGHT INTO N3. PROCEED ALONG N3 UNTIL DURBAN, TURN LEFT INT TURN RIGHT INTO OSBORNE TAXI RANK (DURBAN STATION) OFF-LOAD A ARGYLE STREET (M4) NORTH COAST, TURN LEFT INTO UMHLANGA RIDG BALLITO JUNCTION. RETURN TO ULUNDI PLAZA TAXI RANK USING THE SJ	O ALICE S ND LOAD E INTO N2	STREET AND OFF-LOAD, TURN RIGHT UMNGENI ROAD (R102) AND , PROCEED WITH STAMFORT HILL ROAD AND TURN RIGHT INTO 2 NORTH OR PROCEED WITH M4 NORTH AND JOIN N2 NORTH AT			
12.2	2206YH2207XJ10051905 - ULUNDI TO EMPANGENI					
	FROM ULUNDI PLAZA TAXI RANK JOIN PRINCESS MAGOGO ROAD AND PROCEED TO KIND DINIZULU HIGHWAY (R66) AND JOIN R34 AND TURN INTO BIYELA STREET TO OK TAXI RANK, OFFLOADING AND LOADING , REJOIN R34 TO MAXWELL OLD TAXI RANK LOAD AND OFF-LOAD. RETURN TO ULUND PLAZA TAXI RANK USING THE SAME ROUTE.					
12.3	2206YH2206Y410051906 - ULUNDI TO MELMOTH					
	FROM ULUNDI PLAZA TAXI RANK JOIN PRINCESS MAGOGO ROAD AND PP MELMOTH, TURN LEFT INTO VICTORIA STREET INTO MELMOTH TAXI RAN	ROCEED 1 K. RETUI	TO KIND DINIZULU HIGHWAY (R66) AND JOIN R34, TURN LEFT TO RN TO ULUNDI PLAZA TAXI RANK USING THE SAME ROUTE.			
12.4	2206YH2207J510051907 - ULUNDI TO VRYHEID					
	FROM ULUNDI PLAZA TAXI RANK JOIN PRINCESS MAGOGO ROAD AND PF PROCEED ALONG THE ROAD INTO VRYHEID AND JOIN CHURCH STREET STRETCH CRESCENT STREET DIRECT TO THE RAILWAY STATION TAXI R	INTO VRY	HEID PLAZA TAXI RANK, OFF-LOAD AND LOAD. PROCEED TO			
12.5	2206YH22076I10051908 - ULUNDI TO NONGOMA					
	FROM ULUNDI PLAZA TAXI RANK JOIN PRINCESS MAGOGO ROAD AND PF TO NONGOMA, OFF-LOAD AND LOAD. RETURN TO ULUNDI PLAZA TAXI R					
12.6	2206YH2209QU10051910 - ULUNDI TO MANDINI					
	FROM ULUNDI PLAZA TAXI RANK JOIN PRINCESS MAGOGO ROAD AND JC GINGINDLOVU, TURN RIGHT INTO MANDINI ROAD AND PROCEED TO MAN SAME ROUTE.					
12.7	2206YH11008Z10051912 - ULUNDI TO JOHANNESBURG					
	FROM ULUNDI PLAZA TAXI RANK JOIN PRINCESS MAGOGO ROAD AND JO PASSING VOLKRUST AND JOIN N3 NORTH AND TURN LEFT INTO VOSLOO EAST TURNING INTO RISSIK STREET PROCEED AND TURN RIGHT INTO D TAXI RANK, OFF-LOAD AND LOAD. RETURN TO ULUNDI PLAZA TAXI RANK	RUS TAX	I RANK, OFFLOAD AND REJOIN N3 NORTH. JOIN M1 NORTH INTO M2 S STREET AND TURN LEFT INTO WANDERERS STREET, PARK CITY			
12.8	2206YH2207EP10051913 - ULUNDI TO NKANDLA					
	FROM ULUNDI PLAZA TAXI RANK JOIN PRINCESS MAGOGO ROAD AND JC PROCEED TO NKANDLA TAXI RANK, OFF-LOAD AND LOAD. RETURN TO U					
12.9	2206YH2206YH00051915 - ULUNDI TO NQUTHU VIA BABANANGO					
	FROM ULUNDI PLAZA TAXI RANK JOIN PRINCESS MAGOGO ROAD AND JO TAXI RANK. PROCEED ALONG R68 TO NQUTHU TAXI RANK, OFF-LOAD AN ROUTE.					

5	transport Department:		GAZETTE		
2	Transport Province of KwaZulu-Natal		LGKZNG35-2023-NOV REGION: ALL		
1)	Application Number: APP0160134	2)	Gazette Number: LGKZNG35-2023-NOV		
3)	Applicant: GB MASONDO ID NO. 7409035650080 Association: MAHLABATHINI-ULUNDI TRANS. ASSOCIATION	4)	Applicant Address: P O BOX 514 ULUNDI 3838		
5)	Existing Licence Holder: NOT APPLICABLE ID NO. NOT APPLICABLE	6)	Existing Licence Holder Address: NOT APPLICABLE		
7)	Type of application: ADD AUTHORISATIONS/ROUTES	8)	Operating Licence Number: LGKZN0803001589		
9) 11)	Vehicle Type: MINIBUS Region: ZULULAND	10)	1 X 15 (SEATED) + 0 (STANDING)		
12.1	KZPRERC2797030 - ULUNDI TO MABEDLANA (LOCAL) FROM ULUNDI PLAZA TAXI RANK TURN RIGHT TO JOIN PRINCESS MAG GUMEDE STREET WHICH BECOMES UMKHULUTSHANE STREET AND TU LOADING AND OFFLOADING ALONG THE ROAD, TURN RIGHT ON THE R OFFLOADING ALONG THE ROAD AND TURN BACK TO ULUNDI PLAZA TA	JRN TO JOIN ESERVOIR T	P734 ROAD TO NDLOVANE HIGH SCHOOL ROAD.GO STRAIGHT, ANKS TOWARDS MHLAHLANE RESERVE LOADING AND		
12.2	KZPRERC2797079 - ULUNDI TO MKHAZANA (LOCAL) FROM ULUNDI PLAZA TAXI RANK TURN RIGHT TO JOIN PRINCESS MAG LOADING ALONG THE ROAD STRAIGHT AND PASS MAQHINGA HIGH SCI BACK TOWARDS WHITE UMFOLOZI BRIDGE TOWARDS KWAMJIBHA RES ROUTE.	HOOL TURN	RIGHT TOWARDS GODLUMKHONTO PRIMARY SCHOOL AND TURN		
12.3	KZPRERC2797128 - ULUNDI TO UNIT A (LOCAL) FROM ULUNDI PLAZA TAXI RANK TURN RIGHT TO JOIN PRINCESS MAG MNYAMANA ROAD TURN LEFT TO JOIN MFOLOZI STREET AND TURN BA				
12.4	KZPRERC2797177 - ULUNDI TO UNIT C & D (LOCAL) FROM ULUNDI PLAZA TAXI RANK TURN RIGHT TO JOIN PRINCESS MAG PASS UNIT C LOADING AND OFF LOADING ALONG THE ROAD PASS, PR SECTION D AND TURN LEFT TO JOIN DR. DENNIS MADIDE STREET PRO THE ROAD TURN RIGHT TO JON F.T MDLALOSE STREET LOADING AND USING THE SAME ROUTE.	INCE DABUL	AMANZI SCHOOL TURN RIGHT TO JOIN KING SHAKA STREET TO EMTHONJANENI STREET LOADING AND OFF LOADING ALONG		
12.5	KZPRERC2797226 - ULUNDI TO MASHONA (LOCAL) FROM ULUNDI PLAZA TAXI RANK TURN RIGHT TO JOIN PRINCESS MAG LOADING ALONG THE ROAD, PASS MAHLABATHINI PRIMARY SCHOOL T PROCEED TO ST. FRANCIS HOSPITAL AND TURN BACK TO ULUNDI PLA	URN RIGHT	TO JOIN P702 LOADING AND OFF LOADING ALONG THE ROAD		
12.6	KZPRERC2797275 - ULUNDI TO NKONJENI (LOCAL) FROM ULUNDI PLAZA TAXI RANK TURN RIGHT TO JOIN PRINCESS MAG JOIN P244/MAYIWANE-MASHONA JUNCTION TURN RIGHT WITH D1721 T PROCEED TO KWAPHINDANGENE RESERVE LOADING AND OFF LOADIN LOADING ALONG THE ROAD, PROCEED WITH D1717 TO VEZUNYAWO A RANK USING THE SAME ROUTE.	O NKONJEN NG ALONG TI	I HOSPITAL LOADING AND OFF LOADING ALONG THE ROAD HE ROAD, PROCEED TO KWANGILAZI STORE LOADING AND OFF		
12.7	KZPRERC2797324 - ULUNDI TO NHLAZATSHE (LOCAL) FROM ULUNDI PLAZA TAXI RANK TURN RIGHT TO JOIN PRINCESS MAG LEFT WITH P244 PROCEED TO MHLAHLANE RESERVE LOADING AND OF NHLAZATSHE RESERVE LOADING AND OFF LOADING ALONG THE ROAT	FF LOADING	ALONG THE ROAD, PASS THWASANE HIGH SCHOOL PROCEED TO		
12.8	KZPRERC2797373 - ULUNDI TO XOLO \ LOMO (LOCAL) FROM ULUNDI PLAZA TAXI RANK TURN RIGHT TO JOIN PRINCESS MAGOGO STREET AND TURN RIGHT TO JOIN KING DINIZULU HIGHWAY AND TURN RIGHT TO JOIN P702 PROCEED AND PASS MASHONA, PASS ST FRANSIS, PASS KWAVUTHELA RESERVE, LOADING AND OFF LOADING ALONG THE ROAD AND PROCEED TO XOLO LOADING AND OFF LOADING ALONG THE ROAD PROCEED TO ISPHIVA RESERVE.LOMO LOADING AND OFF LOADING ALONG THE ROAD AND TURN LEFT TO XASANA RESERVE LOADING AND OFF LOADING ALONG THE ROAD AND TURN BACK TO P702 PROCEED TO LOMO RESERVE LOADING AND OFF LOADING ALONG THE ROAD, PROCEED TO ISIPHIVA RESERVE LOADING AND OFF LOADING ALONG THE PROCEED WITH P702 AND PASS LOMO CLINIC LOADING AND OFF LOADING ALONG THE ROAD AND PASS MTHUNZIWOXOLO SCHOOL PROCEED				
12.9	WITHP702 LOADING AND OFF LOADING ALONG THE ROAD AND TURN BACK TO ULUNDI PLAZA TAXI RANK USING THE SAME ROUTE. KZPRERC2797422 - ULUNDI TO NTANDAKUWELA (LOCAL). FROM ULUNDI PLAZA TAXI RANK TURN RIGHT TO JOIN PRINCESS MAGOGO STREET AND TURN RIGHT TO JOIN KING DINIZULU HIGHWAY, TURN RIGHT TO JOIN P702 AND PROCEED TO NTANDAKUWELA RESERVE LOADING AND OFF LOADING ALONG THE ROAD, PROCEED TO MANEKWANE RESERVE LOADING AND OFF LOADING ALONG THE ROAD, PROCEED TO SANGOYANE RESERVE LOADING AND OFF LOADING AND OFF LOADING AND OFF LOADING ALONG THE PRADA DAID TURDI ROACK TO JUNDUL PLATA TAXI RANK USING THE SANGOYANE RESERVE LOADING AND OFF LOADING AND OFF LOADING ALONG THE PRADA DAID TURDI ROACK TO JUNDUL PLATA TAXI RANK USING THE SANGOYANE RESERVE LOADING AND OFF LOADING AND OFF LOADING ALONG THE PRADA DAID TURDI ROACK TO JUNDUL PLATA TAXI RANK USING THE SANGOYANE RESERVE LOADING AND OFF LOADING AND OFF LOADING ALONG THE PRADA DAID TURDI ROACK TO JUNDUL PLATA TAXI RANK USING THE SAME PRIJITE				
12.10	ALONG THE ROAD AND TURN BACK TO ULUNDI –PLAZA TAXI RANK USING THE SAME ROUTE. KZPRERC2797471 - ULUNDI TO WELA (LOCAL) FROM ULUNDI-PLAZA TAXI RANK TURN RIGHT TO JOIN PRINCESS MAGOOGO STREET AND TURN RIGHT TO JOIN KING DINIZULU AND TURN RIGHT WITH P702 AND TURN RIGHT TO WELA RESERVE LOADING AND OFF LOADING ALONG THE ROAD, PASS WELA PRIMARY SCHOOL AND TURN BACK WITH SAME ROUTE TO ULUNDI-PLAZA TAXI RANK.				
12.11	KZPRERC2797520 - ULUNDI TO ZONDELA (LOCAL) FROM ULUNDI - PLAZA TAXI RANK TURN LEFT TO JOIN PRINCESS MAG JOIN KING MPANDE STREET, PASS KING MAGEBA PUBLIC SCHOOL AND				
12.12	KZPRERC2797569 - ULUNDI TO THOKOZA (LOCAL) FROM ULUNDI – PLAZA TAXI RANK TURN RIGHT TO JOIN PRINCESS MA KING CETSHWAYO HIGHWAYIP700 TURN RIGHT TOWARDS THENGISAN LOADING ALONG THE ROAD PROCEED TO THOKOZA RESERVE AND RE	GOGO STRE IGAYE PRIMA	ET, AND TURN LEFT TO JOIN KING DINIZULU, TURN LEFT TO JOIN ARY SCHOOL AND PASS THOKOZA STORE LOADING AND OFF		
12.13	KZPRERC2797618 - ULUNDI TO EZIHLABENI (LOCAL) FROM ULUNDI-PLAZA TAXI RANK TURN RIGHT TO JOIN PRINCESS MAG JOIN KING CETSHWAYO\P700 PASS ONDINI MUSEUM TURN LEFT TO NE ULUNDI PLAZA TAXI RANK WITH SAME ROUTE.	OGO STREE DAYINI AND E	T AND TURN LEFT TO JOIN KING DINIZULU AND TURN LEFT TO SACK TO JOIN P700 TOWARDS EZIHLABENI RESERVE AND BACK TO		

2		transport Department:	
		Transport	
	AUTORIALIAN SALIS	Province of KwaZulu-Natal	REGION: ALL
12.14	FROM ULUNDI - NQUNQE PRIMA THE ROAD AND TURN BACK TO DINDI RESERVE LOADING ALON LOADING AND C LOADING ALON	RY SCHOOL, PASS MLABA TRIBAL AUTHORITY SC TURN BACK TO P700 TURN LEFT TO KWATHUTHU P700,TURN LEFT TO NTABANKULU RESERVE LOA WITH P700 LOADING AND OFF LOADING ALONG T 3 THE ROAD AND TURN BACK TO P700 PROCEED DFF LOADING ALONG THE ROAD AND TURN BACK	IS MAGOGO AND TURN LEFT TO JOIN KING CETSHWAYO HIGHWAY \P700 PASS HOOL, TURN LEFT TO NTILINGWE RESERVE LOADING AND OFF LOADING ALONG I, PROCEED TO NKONJANE LOADING AND OFF LOADING ALONG THE ROAD ,AND DING AND OFF LOADING ALONG THE ROAD. TURN BACK TO P700 PROCEED TO THE ROAD. TURN RIGHT WITH D1702 TO NJOMELWANE RESERVE LOADING AND OFF AND PASS NHLUNGWANE HIGH SCHOOL TURN LEFT TO ZILULWANE RESERVE TO P700 TURN RIGHT WITH D1733 TO NQULWANE RESERVE LOADING AND OFF URN LEFT WITH HLUSHWANA PRIMARY SCHOOL TO BHEKIMBAZO RESERVE AND
12.15	FROM ULUNDI F	16 - ULUNDI TO OKHUKHO (LOCAL) LAZA TAXI RANK TURN RIGHT TO JOIN PRINCESS ETSHWAYOIP700 PASS MGABABA RESERVE LOA DI PLAZA TAXI RANK USING THE SAME ROUTE.	MAGOGO STREET, AND TURN LEFT TO JOIN KING DINIZULU HIGHWAY AND TURN DING AND OFF LOADING ALONG THE ROAD PROCEED TO OKHUKHO MINE AND TURN
12.16	FROM ULUNDI F	RESERVE LOADING AND OFF LOADING ALONG TH	MAGOGO STREET AND TURN LEFT TO KING CETSHWAYO/P700 AND TURN RIGHT E ROAD PASS TSHENILOLWAZI SCHOOL PROCEED TO DUMANENI AND PASS TURN BACK TO ULUNDI-PLAZA TAXI RANK USING THE SAME ROUTE.
12.17	FROM ULUNDI-F	YO AND TURN LEFT WITH D1700 PROCEED TO HL	OGO STREET AND TURN LEFT TO KING DINIZULU HIGHWAY AND TURN LEFT TO OPHEKHULU TURN RIGHT TO D1715 PASS KWAGIJIMA STORE AND TURN BACK AND UNDI-PLAZA TAXI RANK USING THE SAME ROUTE.
12.18	FROM ULUNDI F HIGHWAY PROC LOADING AND C P52/R66 AND TU TO EZIMFABENI ROAD, PROCEE LOADING ALON THULASIZWE RI HOSPITAL AND	EED TO JOIN P522, PROCEED TO MADAKA RESER IFF LOADING ALONG THE ROAD, PROCEED TO M. IRN LEFT WITH P487 TO KWACEZA PROCEED TO RESERVE LOADING AND OFF LOADING ALONG TI D TO DAMBA RESERVE LOADING AND OFF LOADING G THE ROAD, PROCEED TO KWA BRUSH RESERVE SERVE LOADING AND OFF LOADING ALONG THE	JOIN PRINCESS MAGOGO STREET AND TURN RIGHT TO JOIN KING DINUZULU VE LOADING AND OFF LOADING ALONG THE ROAD, PROCEED TO NDINDE RESERVE WE RESERVE, LOADING AND OFF LOADING ALONG THE ROAD PROCEED WITH 9 PHANGGOE RESERVE LOADING AND OFF LOADIND ALONG THE ROAD, PROCEED 1E ROAD, PROCEED TO DLABANE RESERVE LOADING AND OFF LOADING ALONG THE NG ALONG THE ROAD, PROCEED TO NHLONGA RESERVE LOADING AND OFF LOADING AND OFF LOADING THO ROAD, TURN WITH DIT22 TO ROAD, PROCEED TO KWADUVELA RESERVE, AND TURN LEFT TO THULASIZWE IPHONGOZINI SCHOOL LOADING AND OFF LOADING ALONG THE ROAD AND BACK TO
12.19	FROM ULUNDI-1 LEFT TO JOIN P KWAMAHLEZA F TO JOIN P704,F OGODWENI RES TURN BACK WIT	244 AND PROCEED PASS NKONJENI AREA, AND F RESERVE AND TURN RIGHT TO JOIN 2292,PROCE ROCEED AND PASS IDLEBE STORE AND TURN RI SERVE PROCEED TO D1718 AND TURN RIGHT WI	MAGOGO STREET AND TURN RIGHT TO JOIN KING DINIZULU HIGHWAY AND TURN PROCEED TO MHLAHLANE RESERVE AND TURN RIGHT TO JOIN P704 PROCEED TO ED TO GOQO RESERVE, PROCEED TO KWANGENETSHENI RESERVE AND TURN BACK GHT TO D1718, PASS IDLEBE SCHOOL AND TURN RIGHT WITH 2293 PROCEED TO TH P704 PASS MWELASE PRIMARY SCHOOL PROCEED TO MLOVU RESERVE AND MU RESERVE LOADING AND OFF LOADING ALONG THE ROAD AND TURN BACK TO
12.20	FROM ULUNDI F TO P522 PASS N ROAD PROCEE LOADING AND O	IDINDE RESERVE PROCEED PASS KWAMAME TU D PASS SONKESHANA PRIMARY SCHOOL LOADIN DFF LOADING ALONG THE ROAD PROCEED AND P	MAGOGO STREET AND TURN RIGHT TO JOIN KING DINIZULU HIGHWAY PROCEED RN LEFT WITH D1820 TO OSUTU RESERVE LOADING AND OFF LOADING ALONG THE G AND OFF LOADING ALONG THE ROAD ,PROCEED AND PASS OSUTHU SCHOOL ASS QUEEN KAMSWELI SCHOOL LOADING AND OFF LOADING ALONG THE ROAD NG ALONG THE ROAD AND TURN BACK TO ULUNDI PLAZA TAXI RANK USING THE
12.21	FROM ULUNDI F TURN RIGHT TO LANDULWAZI PI) JOIN R34 LOADING AND OFF LOADING ALONG TH RIMARY SCHOOL AND PROCEED TO ESIGODIPHO RIMARY SCHOOL LOADING AND OFF LOADING AL(CESS MAGOGO STREET AND TURN LEFT TO JOIN KING DINIZULU HIGHWAY AND HE ROAD PROCEED AND PASS MAKHOSINI RESERVE AND TURN RIGHT TO LA RESERVE LOADING AND OFF LOADING ALONG THE ROAD, PROCEED AND PASS ONG THE ROAD AND TURN BACK TO ULUNDI PLAZA TAXI RANK USING THE SAME
12.22	FROM ULUNDI F PROCEED TO U PROCEED AND STORE LOADING LOADING ALON PENTECOSTAL	LUNDI 19 WITH PS2 AND TURN RIGHT TO JOIN R33 CROSS MAPHOMA BRIDGE PASS MPGFAZANA CR 3 AND OFF LOADING ALONG THE ROAD PROCEEL 3 THE ROAD AND TURN LEFT PASS MPUNGAMHL CHURCH LOADING AND OFF LOADING ALONG THI	CESS MAGOGO STREET AND TURN LEFT TO JOIN KING DINIZULU HIGHWAY , PROCEED TO EMAKHOSINI RESERVE LOADING AND OFF LOADING ALONG THE ÈCHE PROCEED TO P47 AND TURN RIGHT TO DENNY DALTON PASS MDUMEZWENI) AND TURN RIGHT WITH PASS BUHLEBELANGA SCHOOL LOADING AND OFF OPHE POLICE STATION LOADING AND OFF LOADING ALONG THE ROAD PASS E ROAD PROCEED WITH D 3142 LOADING AND OFF LOADING ALONG THE ROAD AND TURN BACK TO ULUNDI-PLAZA TAXI RANK USING THE SAME ROUTE.
12.23	FROM ULUNDI – PROCEED TO U OFF LOADING A PROCEED TO P	LUNDI 19 WITH R 66 TO JOIN R34 PASS EMAKHOS LONG THE ROAD PROCEED WITH P432 TO BABAN 250,LOADING AND OFF LOADING ALONG THE ROA	NCESS MAGOGO STREET AND TURN LEFT TO JOIN KING DINIZULU HIGHWAY, AND INI RESERVE AND TURN LEFT TO BABANANGO RESERVE WITH P432 LOADING AND IAGO PASS KONINGSDAL FARM PROCEED AND CROSS MPEMBENI BRIDGE D TURN RIGHT TO JOIN P48 PROCEED TO BABANANGO LOADING AND OFF LOADING BANANGO TAXI RANK AND TURN BACK TO ULUNDI –PLAZA TAXI RANK USING THE
12.24	FROM ULUNDI-F TO JOIN P522,P LOADING ALON- LEFT TO KWA-C LOADING AND C DAMBA RESER\ PROCEED TO K LOADING ALON-	ROCEED TO MADAKA RESERVE LOADING AND OF G THE ROAD, PROCEED TO MAME RESERVE, LOA EZA PROCEED TO PHANGODE RESERVE LOADIN IFF LOADING ALONG THE ROAD, PROCEED TO DI //E LOADING AND OFF LOADING ALONG THE ROAD WA-BRUSH RESERVE LOADING AND OFF LOADING	IMAGOGO STREET AND TURN RIGHT TO JOIN KING DINIZULU HIGHWAY PROCEED F LOADING ALONG THE ROAD, PROCEED TO NDINDE RESERVE LOADING AND OFF DING AND OFF LOADING ALONG THE ROAD PROCEED WITH P522, R66 AND TURN 3 AND OFF LOADING ALONG THE ROAD, PROCEED TO EZIMFABENI RESERVE, ABANE RESERVE LOADING AND OFF LOADING ALONG THE ROAD, PROCEED TO 0, PROCEED TO NHLONGA RESERVE LOADING AND OFF LOADING ALONG THE ROAD, 3 ALONG THE ROAD, TURN WITH D172 OT HULASIZWE RESERVE LOADING AND OFF E PROCEED TO P487 TURN RIGHT TO JOIN R34, TURN RIGHT AND PROCEED TO
12.25	KZPRERC27982 FROM ULUNDI F	55 - ULUNDI TO DUMANENI (LOCAL) PLAZA TAX RANK TURN RIGHT TO JOIN PRINCESS	MAGOGO STREET AND TURN LEFT TO JOIN KING DINUZULU AND TURN LEFT TO O DUMANENI RESERVE LOADING AND OFFLOADING AND BACK THROUGH THE SAME



GAZETTE

LGKZNG35-2023-NOV

REGION: ALL

 12.26
 KZPRERC2798304 - ULUNDI TO DUNDEE (LONG DISTANCE) FROM ULUNDI TAXI RANK TURN RIGHT TO JOIN PRINCESS MAGOGO AND TURN LEFT TO JOIN KING DINIZULU HIGHWAY JOIN R66, PROCEED TO ULUNDI19 AND TURN RIGHT TO JOIN R34 PROCEED AND TURN LEFT TO JOIN R33, TURN LEFT AND PROCEED WITH R33 TO DUNDEE AND TURN RIGHT TAXI RANK. OFFLOAD AND LOAD PASSENGERS BACK TO ULUNDI USING THE SAME ROUTE.

 12.27
 KZPRERC2798402 - ULUNDI TO LADYSMITH (LONG DISTANCE) FROM ULUNDI TAXI RANK TURN RIGHT TO JOIN PRINCESS MAGOGO STREET, TURN LEFT TO JOIN KING DINUZULU HIGHWAY, PROCEED TO ULUNDI 19 TURN RIGHT TO JOIN R34, PROCEED TO R30, PROCEED TO R02, PROCEED TO N11 BECOMING NEWCASTLE ROAD, PROCEED TO LADYSMITH TAXI RANK ON QUEEN STREET OFF LOADING AND LOADING AND BACK TO ULUNDI USING THE SAME ROUTE.

	transport Department: Transport Province of KwaZulu-Natal		GAZETTE LGKZNG35-2023-NOV REGION: ALL		
1)	Application Number: APP0160447	2)	Gazette Number: LGKZNG35-2023-NOV		
3)	Applicant: SK NDLOZI ID NO. 6706051084081 Association: NONGOMA TAXI ASSOCIATION	4)	Applicant Address: TAXI BUSINESS P.O. BOX 1851 NONGOMA 3950		
5)	Existing Licence Holder: NOT APPLICABLE ID NO. NOT APPLICABLE	6)	Existing Licence Holder Address: NOT APPLICABLE		
7)	Type of application: ADD AUTHORISATIONS/ROUTES	8)	Operating Licence Number: LGKZN0803001140		
9)	Vehicle Type: MINIBUS	10)	1 X 15 (SEATED) + 0 (STANDING)		
11)	Region: ZULULAND				
	FROM NONGOMA TAXI RANK TURN LEFT AT JUNCTION ALONG ROAD VRYHEID TURN LEFT INTO ROAD R69 AND CROSS OVER R34 REACHI TURN RIGHT INTO ROAD R34 PROCEED STRAIGHT ALONG THE MAIN JUNCTION TURN RIGHT ALONG N11 PROCEED STRAIGHT ALONG THE MAIN PROCEED TO ROBOTS TURN LEFT ALONG ROAD R23 TO HEIDELBUR PICK UPS) ON PROCEEDING JUST BEFORE HEIDELBURG CROSS OVE BE DROPPED OFF, TURN RIGHT AND ENTER N3 HIGHWAY TO JOHANI STREET AND CROSS OVER TO ROBOTS TO THE APPROVED TAXI RAM MADE ON THE WAY BACK).	NG T JUNCTIC ROAD PASS U IST AS OUR R G PROCEED S R N3 SUBWAY NESBURG. AT	IN TAKE LEFT ALONG ROAD R33 TO DUNDEE AT BLOOD RIVER JITRECHT (NO PICK UP OR DROP) AND PROCEED TO NEWCASTLE T EFREHMENT POINT (NO PASSENGERS WILL BE PICKED UP) AND JITRAIGHT TO BELFOUR (DROP CAN BE MADE AT BELFOUR, NO Y, DROP CAN BE MADE AT HEILDELBURG IF NO PASSENGERS TO BOKSBURG VOLKRUST TURN LEFT ALONG BARRY MARIAN		
12.2	22076/2206YH10151386 - NONGOMA TO ULUNDI. FROM THE TAXI RANK, TURN RIGHT TO THE MAIN ROAD AND JOIN R6 APPROVED TAXI RANK IN ULUNDI WHERE LOAD OFF PASSENGERS W ALONG THE ROUTE).				
12.3	22076122076100151383 - NONGOMA TO MAHHASHINI FROM LOCAL TAXI RANK IN NONGOMA TURN (R) TO MAIN ROAD AND TAKE (L) ALONG ROAD R618 TO NGOMI AREA, AT NHLOPHENKULU AREA TURN (R) ALONG ROAD R66. AT MSHANELO AREA TURN (L) ON ROAD D1817 TO ESIQOKOLWENI AREA AND RETURN ALONG THE SAME ROUTE TO ROAD TO R618 AND PROCEED TO MAHHASHINI AREA TURN (L) ALONG ROAD D1820 WHERE COMMUNITY RANK IS PASSENGERS WILL BE OFF-LOADED AND PICKED UP BACK TO NONGOMA ALONG THE SAME ROUTE (PICK AND DROP IS MADD EALL THE WAY).				
12.4	22076I2209QU10151384 - NONGOMA TO MANDENI FROM NONGOMA TAXI RANK TURN (R) JOINING ROAD R66 TO ULUDI, NO PICK-UP. PROCEED TO THE JUNCTION, TURN (L) AND PROCEED TO MELMOTH (DROP CAN BE MADE, NO PICK-UP) AND PROCEED ALONG THE SAME ROAD BUT RETURN TO BE R34 TO NDUNDULE WHERE THE ROAD BECOME R66 AND REACH ESHOWE, (DROP OFF IS MADE NO PICK-UP) AND PROCEED TO GINGINDLOVU AND TURN (R) ALONG RD R102 TO DARNAL. TURN (R) TO ROAD R258 VIA AMATIKULU DROP OFF NO PICK UPS AND PROCEED TO ISITHEBE ON THE SAME ROAD, OFF LOADING IS MADE AND PROCEED TO MANDENI TAXI RANK WHERE PASSENGERS WILL BE PICKED UP IN RETURN TRIP.				
12.5	22076I22074410050371 - FROM NONGOMA TO MTUBATUBA AND RETU	RN			
12.6	22076I2207SN10050372 - NONGOMA TO HLABISA				
	FROM NONGOMA TO HLABISA AND RETURN				

	transport Department: Transport Province of KwaZulu-Natal		GAZETTE LGKZNG35-2023-NOV REGION: ALL			
1)	Application Number: APP0161279	2)	Gazette Number: LGKZNG35-2023-NOV			
3)	Applicant: BJ XHAKAZA ID NO. 5312145331082 Association: NONGOMA TAXI ASSOCIATION	4)	Applicant Address: P O BOX 1851 NONGOMA 3950			
5)	Existing Licence Holder: NOT APPLICABLE ID NO. NOT APPLICABLE	6)	Existing Licence Holder Address: NOT APPLICABLE			
7)	Type of application: ADD AUTHORISATIONS/ROUTES	8)	Operating Licence Number: LGKZN0803000411			
9)	Vehicle Type: MINIBUS	10)	1 X 15 (SEATED) + 0 (STANDING)			
11)	Region: ZULULAND					
12.1	2207611205CN10151387 - NONGOMA TO VOSLOORUS. FROM NONGOMA TAXI RANK TURN LEFT AT JUNCTION ALONG ROAD R618 PROCEED STRAIGHT ALONG THE MAIN ROAD PASS NGOME BEFORE VRYHEID TURN LEFT INTO ROAD R39 AND CROSS OVER R34 REACHING T JUNCTION TAKE LEFT ALONG ROAD R33 TO DUNDEE AT BLOOD RIVER TURN RIGHT INTO ROAD R34 PROCEED STRAIGHT ALONG THE MAIN ROAD PASS UTRECHT (NO PICK UP OR DROP) AND PROCEED TO NEWCASTLE T JUNCTION TURN RIGHT ALONG N11 PROCEED STRAIGHT TO VOLKRUST AS OUR REFREHMENT POINT (NO PASSENGERS WILL BE PICKED UP) AND PROCEED TO ROBOTS TURN LEFT ALONG ROAD R23 TO HEIDELBURG PROCEED STRAIGHT TO BELFOUR (DROP CAN BE MADE AT BELFOUR, NO PICK UPS) ON PROCEEDING JUST BEFORE HEIDELBURG CROSS OVER N3 SUBWAY, DROP CAN BE MADE AT HEILDELBURG IF NO PASSENGERS TO BE DROPPED OFF, TURN RIGHT AND ENTER N3 HIGHWAY TO JOHANNESBURG. AT BOKSBURG VOLKRUST TURN LEFT ALONG BARRY MARIAN STREET AND CROSS OVER TO ROBOTS TO THE APPROVED TAXI RANK AND RETURN WITH A LOAD ALONG THE SAME ROUTE (NO PICK UPS TO BE MADE ON THE WAY BACK).					
12.2	22076I2202BQ10050359 - NONGOMA TO NEWCASTLE FROM NONGOMA TAXI RANK, TURN LEFT INTO R618, PROCEED ALO TO R33 ALONG VRYHEID. PROCEED ALONG R33 AND BLOOD RIVIER CAN BE MADE ONLY). PROCEED ALONG R34 AND PASS OSIZWENI AN NEWCASTLE TAXI RANK. OFF LOAD, LOAD AND RETURN ALONG THE	T-JUNCTION T	URN RIGHT INTO R34 PROCEED ALONG R34 TO UTRECHT (DROP (NO DROP ONLY) AND PROCEED TO NEWCASTLE, INTO			
12.3	22076I22076I00050361 - NONGOMA TO PONGOLA FROM NONGOMA TAXI RANK, TURN RIGHT INTO R66, PROCEED ALOI MAGUDU ALONG R66, AT THE T JUNCTION TURN LEFT ALONG N2 RO PONGOLA. OFF-LOAD, LOAD AND RETURN ALONG FORWARD ROUTE	AD, ENTERING	ASS MAHLANGASI (DROP CAN BE MADE), AND PROCEED TO TOWN, AND TURN RIGHT TO THE APPROVED TAXI RANK IN			
12.4	22076/22077Z10050362 - NONGOMA TO MKHUZE FROM NONGOMA TAXI RANK, TURN LEFT TO MAIN ROAD AND PROCEED TO THE JUNCTION AND TAKE RIGHT ALONG R618 AT SIPHAMBANWENI, TURN LEFT ALONG P234, AND PASS EKUTHOKOZENI (PICK-UPS IS MADE SUBJECT TO CONDITION 5 BELOW), PROCEED ALONG P234 TO N2 AND CROSS OVER TO N2 TO MKHUZE MAIN ROAD AND TURN LEFT TO APPROVED TAXI RANK AT MKHUZE. OFFLOAD AND LOAD RETURN ALONG THE FORWARD ROUTE IN REVERSE.					
12.5	2207612206YH10151386 - NONGOMA TO ULUNDI. FROM THE TAXI RANK, TURN RIGHT TO THE MAIN ROAD AND JOIN RI APPROVED TAXI RANK IN ULUNDI WHERE LOAD OFF PASSENGERS V ALONG THE ROUTE).	66 AND PROCE	ED TO ULUNDI, AT THE SECOND ROBOT, TURN LEFT INTO D UP AT THE RANK IN RETURN (DROP AND PICK UP WILL BE MADE			
12.6	22076/2209QU10151384 - NONGOMA TO MANDENI FROM NONGOMA TAXI RANK TURN (R) JOINING ROAD R66 TO ULUDI, NO PICK-UP. PROCEED TO THE JUNCTION, TURN (L) AND PROCEED TO MELMOTH (DROP CAN BE MADE, NO PICK-UP) AND PROCEED ALONG THE SAME ROAD BUT RETURN TO BE R34 TO NDUNDULE WHERE THE ROAD BECOME R66 AND REACH ESHOWE, (DROP OFF IS MADE NO PICK-UP) AND PROCEED TO GINGINDLOVU AND TURN (R) ALONG RD R102 TO DARNAL. TURN (R) TO ROAD R258 VIA AMATIKULU DROP OFF NO PICK UPS AND PROCEED TO GINGINDLOVU AND TURN (R) ALONG RD R102 TO DARNAL. TURN (R) TO ROAD R258 VIA AMATIKULU DROP OFF NO PICK UPS AND PROCEED TO ISTHEBE ON THE SAME ROAD, OFF LOADING IS MADE AND PROCEED TO MANDENI TAXI RANK WHERE PASSENGERS WILL BE PICKED UP IN RETURN TRIP.					
12.7	22076I22074410050371 - FROM NONGOMA TO MTUBATUBA AND RETU	JRN				
12.8	22076I2207SN10050372 - NONGOMA TO HLABISA					
	FROM NONGOMA TO HLABISA AND RETURN					

		transport Department: Transport Province of KwaZulu-Natal		GAZETTE LGKZNG35-2023-NOV REGION: ALL	
1)	Application Nun	nber: APP0161353	2)	Gazette Number: LGKZNG35-2023-NOV	
3)	Applicant: MM N ID NO. 52112558 Association: NC		4)	Applicant Address: P.O. BOX 1851 NONGOMA	
5)	Existing Licence ID NO. NOT APP	9 Holder: NOT APPLICABLE LICABLE	6)	3950 Existing Licence Holder Address: NOT APPLICABLE	
7)	Type of applicat	ion: ADD AUTHORISATIONS/ROUTES	8)	Operating Licence Number: LGKZN0803000776	
9)	Vehicle Type: M	INIBUS	, 10)	1 X 15 (SEATED) + 0 (STANDING)	
11)	Region: ZULULA	ND			
10.0	VRYHEID TURN TURN RIGHT INT JUNCTION TURN PROCEED TO RI PICK UPS) ON P BE DROPPED OI STREET AND CF MADE ON THE V	LEFT INTO ROAD R69 AND CROSS OVER R34 REACI 'O ROAD R34 PROCEED STRAIGHT ALONG THE MAI I RIGHT ALONG M1 PROCEED STRAIGHT TO VOLKF DBOTS TURN LEFT ALONG ROAD R23 TO HEIDELBU ROCEEDING JUST BEFORE HEIDELBURG CROSS O' FF, TURN RIGHT AND ENTER N3 HIGHWAY TO JOHA NOSS OVER TO ROBOTS TO THE APPROVED TAXI R (AY BACK).	HING T JUNCTIC N ROAD PASS L RUST AS OUR R RG PROCEED S /ER N3 SUBWA' NNESBURG. AT	ED STRAIGHT ALONG THE MAIN ROAD PASS NGOME BEFORE DN TAKE LEFT ALONG ROAD R33 TO DUNDEE AT BLOOD RIVER JTRECHT (NO PICK UP OR DROP) AND PROCEED TO NEWCASTLE T IERFEHMENT POINT (NO PASSENGERS WILL BE PICKED UP) AND STRAIGHT TO BELFOUR (DROP CAN BE MADE AT BELFOUR, NO Y, DROP CAN BE MADE AT HEILDELBURG IF NO PASSENGERS TO BOKSBURG VOLKRUST TURN LEFT ALONG BARRY MARIAN RN WITH A LOAD ALONG THE SAME ROUTE (NO PICK UPS TO BE	
12.2	FROM APPROVE LEFT INTO D185 PASS MPUMALA BACK INTO D181	5 TO EKUVUKENI AREA AND RETURN BACK INTO D1 NGA AREA AND RETURN BACK INTO D1810. PROCE	810. PROCEED ED ALONG D18 ⁴ THI AREA , INT	IKHALENI AREAS TURN LEFT INTO D1810 TO MAPHOPHOMA. TURN ALONG D1810 AND TURN RIGHT INTO D1853 TO SHELEZA AND 10 AND TURN LEFT INTO D1903 TO DABHAZI AREA AND RETURN O R618 AND PASS HLABISA AND PROCEED TO MAPHOPHOMA ITE IN REVERSE.	
12.3	220761220744100	50371 - FROM NONGOMA TO MTUBATUBA AND RET	URN		
12.4	22076/2206YH10151386 - NONGOMA TO ULUNDI. FROM THE TAXI RANK, TURN RIGHT TO THE MAIN ROAD AND JOIN R66 AND PROCEED TO ULUNDI, AT THE SECOND ROBOT, TURN LEFT INTO APPROVED TAXI RANK IN ULUNDI WHERE LOAD OFF PASSENGERS WILL BE PICKED UP AT THE RANK IN RETURN (DROP AND PICK UP WILL BE MADE ALONG THE ROUTE).				
12.5		151384 - NONGOMA TO MANDENI		PROCEED TO THE JUNCTION, TURN (L) AND PROCEED TO	
	MELMOTH (DRO BECOME R66 AM TURN (R) TO RO	P CAN BE MADE, NO PICK-UP) AND PROCEED ALON ID REACH ESHOWE, (DROP OFF IS MADE NO PICK-U	G THE SAME RO JP) AND PROCE ND PROCEED T	OAD BUT RETURN TO BE R34 TO NDÙIÑDULE WHERE THE ROAD ED TO GINGINDLOVU AND TURN (R) ALONG RD R102 TO DARNAL. O ISITHEBE ON THE SAME ROAD, OFF LOADING IS MADE AND	
12.6	MELMOTH (DRO BECOME R66 AN TURN (R) TO RO PROCEED TO M	P CAN BE MADE, NO PICK-UP) AND PROCEED ALON ND REACH ESHOWE, (DROP OFF IS MADE NO PICK-U AD R258 VIA AMATIKULU DROP OFF NO PICK UPS A	G THE SAME RO JP) AND PROCE ND PROCEED T	OAD BUT RETURN TO BE R34 TO NDÙNDULE WHERE THE ROAD ED TO GINGINDLOVU AND TURN (R) ALONG RD R102 TO DARNAL. O ISITHEBE ON THE SAME ROAD, OFF LOADING IS MADE AND	

	transport Department: Transport Province of KwaZulu-Natal		GAZETTE LGKZNG35-2023-NOV REGION: ALL		
1)	Application Number: APP0161354	2)	Gazette Number: LGKZNG35-2023-NOV		
3)	Applicant: MM NDWANDWE ID NO. 5211255847087 Association: NONGOMA TAXI ASSOCIATION	4)	Applicant Address: P.O. BOX 1851 NONGOMA		
5)	Existing Licence Holder: NOT APPLICABLE ID NO. NOT APPLICABLE	6)	3950 Existing Licence Holder Address: NOT APPLICABLE		
7)	Type of application: ADD AUTHORISATIONS/ROUTES	8)	Operating Licence Number: LGKZN0803001651		
9)	Vehicle Type: MINIBUS	10)	1 X 15 (SEATED) + 0 (STANDING)		
11)	Region: ZULULAND				
12.1	22076I1205CN10151387 - NONGOMA TO VOSLOORUS.				
	FROM NONGOMA TAXI RANK TURN LEFT AT JUNCTION ALONG ROAD R618 PROCEED STRAIGHT ALONG THE MAIN ROAD PASS NGOME BEFORE VRYHEID TURN LEFT INTO ROAD R69 AND CROSS OVER R34 REACHING T JUNCTION TAKE LEFT ALONG ROAD R33 TO DUNDEE AT BLOOD RIVER TURN RIGHT INTO ROAD R34 PROCEED STRAIGHT ALONG THE MAIN ROAD PASS UTRECHT (NO PICK UP OR DROP) AND PROCEED TO NEWCASTLE T JUNCTION TURN RIGHT ALONG N11 PROCEED STRAIGHT TO VOLKRUST AS OUR REFREHMENT POINT (NO PASSENGERS WILL BE PICKED UP) AND PROCEED TO ROBOTS TURN LEFT ALONG ROAD R23 TO HEIDELBURG PROCEED STRAIGHT TO BELFOUR (DROP CAN BE MADE AT BELFOUR, NO PICK UPS) ON PROCEEDING JUST BEFORE HEIDELBURG CROSS OVER N3 SUBWAY, DROP CAN BE MADE AT HEILDELBURG IF NO PASSENGERS TO BE DROPPED OFF, TURN RIGHT AND ENTER N3 HIGHWAY TO JOHANNESBURG. AT BOKSBURG VOLKRUST TURN LEFT ALONG BARRY MARIAN STREET AND CROSS OVER TO ROBOTS TO THE APPROVED TAXI RANK AND RETURN WITH A LOAD ALONG THE SAME ROUTE (NO PICK UPS TO BE MADE ON THE WAY BACK).				
12.2	22076122076100050366 - NONGOMA TO MAPHOPHOMA FROM APPROVE TAXI RANK IN NONGOMA, TURN LEFT INTO MAIN ROAD, INTO ESIKHALENI AREAS TURN LEFT INTO D1810 TO MAPHOPHOMA. TURN LEFT INTO D1855 TO EKUVUKENI AREA AND RETURN BACK INTO D1810. PROCEED ALONG D1810 AND TURN RIGHT INTO D1853 TO SHELEZA AND PASS MPUMALANGA AREA AND RETURN BACK INTO D1810. PROCEED ALONG D1810 AND TURN LEFT INTO D1903 TO DABHAZI AREA AND RETURN BACK INTO D1810. PROCEED ALONG D1810 AND PASS HLAMBANYATHI AREA, INTO R618 AND PASS HLABISA AND PROCEED TO MAPHOPHOMA APPROVED TAXI RANK. OFFLOAD. LOAD AND RETURN ALONG THE FORWARD ROUTE IN REVERSE.				
12.3	2207611205GJ10151381 - NONGOMA TO JOHANNESBURG FROM NONGOMA TAXI RANK TURN LEFT AT JUNCTION ALONG ROAD F VRYHIED TURN LEFT INTO ROAD R69 AND CROSS OVER R34 AND REA RIGHT TO ROAD R34 PROCEED STRAIGHT ALONG THE MAIN ROAD PAS TURN RIGHT ALONG N11 PROCEED STRAIGHT TO VOLKRUST AS OUR I THE ROBOTS TURN LEFT ALONG ROAD R23 TO HEILDELBERG PROCEE BELFOUR NO PICK UPS) AND PROCEED BEFORE REACHING HEILDELE JOHANNESBURG PROCEED STRAIGHT ALONG THE MAIN ROAD PASS E LEFT ROAD M2 TO THE CITY WHEN IN TOWN LEFT FROM M2 AND TAK WANDERERS STREET AND TURN LEFT TURN LEFT TO THE TAXI CITY / ROUTE, NO DROP WILL BE MADE UNTIL REACHING NONGOMA MAGIST	CH T JUNCTI SS UTRECHT REFRESTMEL ED STRAIGHT BERG CROSS BOKSBURG R E RISSIK STF AS OUR DEST	ON TAK LEFT ON ROAD R33 TO DUNDEE. AT BLOOD RIVER TURN (NO PICK OR DROP) AND PROCEED TO NEWCASTLE T JUNCTION YT POINT (NO PASSENGERS TO BE PICKED UP) AND PROCEED TO ALONG THE MAIN ROAD PAST BELFOUR (DROP CAN BE MADE AT OVER N3 SUBWAY AND TURN RIGHT ENTERING N3 HIGHWAY TO EACHING VOSLOORUS (NO PICK OR DROP IS MADE) AND EXIT EET AND TURN RIGHT AT THE ROBOTS TURN RIGHT ALONG TINATION, LOAD WILL BE TAKEN AND RETURN ALONG THE SAME		

		transport Department: Transport Province of KwaZulu-Natal		GAZETTE LGKZNG35-2023-NOV REGION: ALL	
1)	Application Nur	nber: APP0156431	2)	Gazette Number: LGKZNG35-2023-NOV	
3)	Applicant: EM N ID NO. 73091156 Association: MA		4)	Applicant Address: PO BOX 627 KWADUKUZA 4450	
5)	Existing Licence ID NO. NOT APP	e Holder: NOT APPLICABLE PLICABLE	6)	Existing Licence Holder Address: NOT APPLICABLE	
7)	Type of applicat	tion: ADD AUTHORISATIONS/ROUTES	8)	Operating Licence Number: LGKZN0903000991	
9)	Vehicle Type: M	INIBUS	10)	1 X 15 (SEATED) + 0 (STANDING)	
11)	Region: ILEMBE				
12.1	FROM STANGER GLEDHOW MILL PLAZA PROCEE ROAD, TURN LE	ROAD, TURN LEFT TO R102, TURN RIGHT TO R74 PROC D STRAIGHT TURN LEFT TO JOIN R102, PASS GATE WA	CEED TO JOII Y MALL, TUR	EET, TURN LEFT TO BALCOMB STREET, TURN RIGHT TO N N2 SOUTH FREEWAY, PASS UMVOTI PLAZA, THONGATHI TOLL N RIGHT TO JOIN M4 SOUTH, TURN RIGHT TO SANDILE THUSI RN RIGHT TO CART WRIGHT TAXI RANK DROP OFF AND PICK	
12.2	KZPRERC2947460 - STANGER TO EMPANGENI FROM STANGER TAXI RANK AT THE CORNER OF CATO STREET AND BALCOMB STREET, TURN LEFT TO BALCOMB STREET, TURN RIGHT TO GLEDHOW MILL ROAD TURN RIGHT TO KING SHAKA STREET, TURN LEFT TO R74, PROCEED TO JOIN N2 NORTH FREEWAY, PROCEED STRAIGHT PASS MTHUNZINI TOLL PLAZA, PROCEED TAKE OFF RAMP TO TURN LEFT TO R74 ATURN LEFT TO MPALA STREET, JOIN TANNER ROAD, TURN RIGHT TO KNUTZEN STREET, TURN LEFT TO MORRIS STREET, TURN RIGHT R102, TURN LEFT TO R34 PASS FIVE WAYS MALL, PROCEED TURN RIGHT TO TURNBULL STREET, TURN LEFT TO COMMERCIAL STREET, TURN LEFT TO MAXWELL STREET, TURN RIGHT TO A- TAXI RANK (LOT 16) DROP OFF AND PICK UP PASSENGERS AND RETURN WITH THE SAME ROUTE.				
12.3	KZPRERC2947509 - STANGER TO ESHOWE FROM STANGER TAXI RANK AT THE CORNER OF CATO STREET AND BALCOMB STREET, TURN LEFT TO BALCOMB STREET, TURN RIGHT TO GLEDHOW MILL ROAD, TURN LEFT TO R102, PROCEED PASS NEW GUELDERLAND, PASS DARNALL, PASS INKWAZI, PASS FORT PEARSON, PASS MATIGULU RIVER, PASS GINGINDLOVU, TURN LEFT TO R66, PROCEED STRAIGHT TURN LEFT TO JOHN ROSS STREET, TURN RIGHT TO KANGELA STREET, AND TURN LEFT TO ESHOWE TAXI RANK DROP OFF AND PICK UP RETURN WITH THE SAME ROUTE.				
12.4	FROM STANGER GLEDHOW MILL		SS GROUTVII	EET, TURN LEFT TO BALCOMB STREET, TURN RIGHT INTO LLE, PASS SHAKASKRAAL, PROCEED STRAIGHT TURN RIGHT TO THE SAME ROUTE.	
12.5	FROM STANGER GLEDHOW MILL	ROAD, TURN RIGHT TO KING SHAKA STREET, TURN LE DCEED STRAIGHT TO KRANSKOP AND TURN LEFT TO K	FT TO R74, F	EET, TURN LEFT TO BALCOMB STREET, TURN LEFT INTO PROCEED STRAIGHT PASS MAPHUMULO, TURN RIGHT TO MAIN AXI RANK DROP OFF AND PICK UP PASSENGERS RETURN WITH	

		transport Department: Transport Province of KwaZulu-Natal		GAZETTE LGKZNG35-2023-NOV REGION: ALL	
1)	Application Nun	nber: APP0158468	2)	Gazette Number: LGKZNG35-2023-NOV	
3)	Applicant: SS G ID NO. 87082157 Association: MA		4)	Applicant Address: KWATSHOBHO AREA MAPHUMULO 4470	
5)	Existing Licence ID NO. NOT APP	B Holder: NOT APPLICABLE LICABLE	6)	Existing Licence Holder Address: NOT APPLICABLE	
7)	Type of applicat	ion: ADD AUTHORISATIONS/ROUTES	8)	Operating Licence Number: LGKZN0903000931	
9)	Vehicle Type: M	INIBUS	10)	1 X 15 (SEATED) + 0 (STANDING)	
11)	Region: ILEMBE				
12.1	FROM STANGER GLEDHOW MILL PLAZA PROCEE ROAD, TURN LE	ROAD, TURN LEFT TO R102, TURN RIGHT TO R74 P D STRAIGHT TURN LEFT TO JOIN R102, PASS GATE	ROCEED TO JOIN WAY MALL, TUR	EET, TURN LEFT TO BALCOMB STREET, TURN RIGHT TO N N2 SOUTH FREEWAY, PASS UMVOTI PLAZA, THONGATHI TOLL N RIGHT TO JOIN M4 SOUTH, TURN RIGHT TO SANDILE THUSI RN RIGHT TO CART WRIGHT TAXI RANK DROP OFF AND PICK	
12.2					
12.3	KZPRERC2947509 - STANGER TO ESHOWE FROM STANGER TAXI RANK AT THE CORNER OF CATO STREET AND BALCOMB STREET, TURN LEFT TO BALCOMB STREET, TURN RIGHT TO GLEDHOW MILL ROAD, TURN LEFT TO R102, PROCEED PASS NEW GUELDERLAND, PASS DARNALL, PASS INKWAZI, PASS FORT PEARSON, PASS MATIGULU RIVER, PASS GINGINDLOVU, TURN LEFT TO R66, PROCEED STRAIGHT TURN LEFT TO JOHN ROSS STREET, TURN RIGHT TO KANGELA STREET, AND TURN LEFT TO ESHOWE TAXI RANK DROP OFF AND PICK UP RETURN WITH THE SAME ROUTE.				
12.4	FROM STANGER GLEDHOW MILL		PASS GROUTVII	EET, TURN LEFT TO BALCOMB STREET, TURN RIGHT INTO LLE, PASS SHAKASKRAAL, PROCEED STRAIGHT TURN RIGHT TO THE SAME ROUTE.	
12.5	FROM STANGER GLEDHOW MILL	ROAD, TURN RIGHT TO KING SHAKA STREET, TURN DCEED STRAIGHT TO KRANSKOP AND TURN LEFT T	N LEFT TO R74, F	EET, TURN LEFT TO BALCOMB STREET, TURN LEFT INTO ROCEED STRAIGHT PASS MAPHUMULO, TURN RIGHT TO MAIN XXI RANK DROP OFF AND PICK UP PASSENGERS RETURN WITH	

		transport Department: Transport Province of KwaZulu-Natal		GAZETTE LGKZNG35-2023-NOV REGION: ALL		
1)	Application Nun	nber: APP0162328	2)	Gazette Number: LGKZNG35-2023-NOV		
3)	Applicant: P MK ID NO. 89051260 Association: DC		4)	Applicant Address: PO BOX 145 SHAKASKRAAL 4430		
5)	Existing Licence ID NO. NOT APF	e Holder: NOT APPLICABLE PLICABLE	6)	Existing Licence Holder Address: NOT APPLICABLE		
7)	Type of applicat	ion: NEW OPERATING LICENCE	8)	Operating Licence Number: NOTAVAILABLE		
9)	Vehicle Type: M	INIBUS	10)	1 X 15 (SEATED) + 0 (STANDING)		
11)	Region: ILEMBE					
12.1	BALLITO VIA SH FROM BALLITO UMHLALI,SHAKA)047557 - SHAKASKRAAL - TONGAAT AKASKRAAL TO TONGAAT BUSINESS PARK TAXI RANK (PICK UP PASSENGERS) JO HEAD,COMPENSATION AND FRASERS AND DROPPING SERS,SHAKASHEAD,COMPENSATION ,UMHLALI, SHAKAS	OFF IN TOW	IN CENTRE AT TONGAAT TAXI RANK AND RETURN ALONG SAME		
12.2	FROM BALLITO OCEAN DRIVE, S TOWNSHIP, GLE	SHEFFIELD DRIVE, MR474, N2 TO SHAKA'S HEAD, R102, UN	IHLALI VILLA	LIITO DRIVE, COMPENSATION BEACH ROAD, DOLPHIN CRESCENT, IGE,R102 TO SHAKA KRAAL, NKOBONGO 2 TO STANGER TOWN CENTRE AND RETURN ALONG SAME ROUTE		
12.3	FROM BALLITO BALLITO DRIVE,			AN DRIVE, DOLPHIN CRESCENT, COMPENSATION BEACH ROAD, N HIGHWAY TO TONGAAT TOWN CENTRE FOR DROP OFF AND		
12.4	FROM BALLITO)047561 - BALLITO TO DURBAN BUSINESS PARK TAXI RANK,PICK UP,ALONG M4 SOUTH, D BALLITO BUSINESS PARK.	ZIMBALI (PI	CK UP) TO DURBAN CITY CENTRE PICK UP AND RETURN ALONG		
12.5	FROM BALLITO	2206LS2206LS00047563 - BALLITO TO EMPANGENI FROM BALLITO BUSINESS PARK TAXI RANK, M4 NORTH, DIRECT TO TAWA ROAD, R34, TO "A" TAXI RANK DROPPING OFF ONLY AND RETURN EMPTY TO BALLITO BUSINESS PARK.				
12.6	2206LS2206LS00	0047564 - BALLITO TO DRIEFONTEIN				
		BUSINESS PARK TAXI RANK, PICK UP,SHAKASKRAAL TA) BALLITO BUSINESS PARK TAXI RANK.	XI RANK TO	DRIEFONTEIN (DROP OFF AND PICK UP) AND RETURN ALONG		
12.7	FROM BALLITO)047565 - BALLITO TO GLENDALE BUSINESS PARK,PICKING UP AND DROPPING OFF ALON SAME ROUTE TO BALLITO BUSINESS PARK PICKING UP		ASHEAD, UMHLALI, BHIDAKHONA PRIMARY, GLENDALE SAPS AND NG OFF ALONG THE ROAD.		

		transport Department: Transport Province of KwaZulu-Natal		GAZETTE LGKZNG35-2023-NOV REGION: ALL
1)	Application Nun	nber: APP0162331	2)	Gazette Number: LGKZNG35-2023-NOV
3)	Applicant: NM N ID NO. 86070552 Association: DC		4)	Applicant Address: PO BOX 2544 UMHLALI 4390
5)	Existing Licence ID NO. NOT APP	e Holder: NOT APPLICABLE PLICABLE	6)	Existing Licence Holder Address: NOT APPLICABLE
7)	Type of applicat	tion: NEW OPERATING LICENCE	8)	Operating Licence Number: NOTAVAILABLE
9)	Vehicle Type: M	INIBUS	10)	1 X 15 (SEATED) + 0 (STANDING)
11)	Region: ILEMBE			
12.1	2.1 2100JU2206LS10047557 - SHAKASKRAAL - TONGAAT BALLITO VIA SHAKASKRAAL TO TONGAAT FROM BALLITO BUSINESS PARK TAXI RANK (PICK UP PASSENGERS) JOIN R102 SHAKASKRAAL (PICKING UP AND DROPPING OFF) UMHLALI,SHAKAHEAD,COMPENSATION AND FRASERS AND DROPPING OFF IN TOWN CENTRE AT TONGAAT TAXI RANK AND RETURN ALONG SAME ROUTE TO FRASERS,SHAKASHEAD,COMPENSATION, UMHLALI, SHAKASKRAAL AND FINALLY TO BALLITO BUSINESS PARK TAXI RANK.			
12.2	FROM BALLITO I OCEAN DRIVE, S TOWNSHIP, GLE	SHEFFIELD DRIVE,MR474,N2 TO SHAKA'S HEAD,R102,L	JMHLALI VILLA	LIITO DRIVE, COMPENSATION BEACH ROAD, DOLPHIN CRESCENT, GE,R102 TO SHAKA KRAAL, NKOBONGO 2 TO STANGER TOWN CENTRE AND RETURN ALONG SAME ROUTE
12.3	FROM BALLITO I BALLITO DRIVE,			AN DRIVE, DOLPHIN CRESCENT, COMPENSATION BEACH ROAD, I HIGHWAY TO TONGAAT TOWN CENTRE FOR DROP OFF AND
12.4	FROM BALLITO)047561 - BALLITO TO DURBAN BUSINESS PARK TAXI RANK,PICK UP,ALONG M4 SOUT O BALLITO BUSINESS PARK.	H,ZIMBALI (PI	CK UP) TO DURBAN CITY CENTRE PICK UP AND RETURN ALONG
12.5			WA ROAD,R3	4, TO "A" TAXI RANK DROPPING OFF ONLY AND RETURN EMPTY TO
12.6	2206LS2206LS00	0047564 - BALLITO TO DRIEFONTEIN		
		BUSINESS PARK TAXI RANK, PICK UP,SHAKASKRAAL 1 O BALLITO BUSINESS PARK TAXI RANK.	TAXI RANK TO	DRIEFONTEIN (DROP OFF AND PICK UP) AND RETURN ALONG
12.7	FROM BALLITO I	0047565 - BALLITO TO GLENDALE BUSINESS PARK,PICKING UP AND DROPPING OFF ALC 8 SAME ROUTE TO BALLITO BUSINESS PARK PICKING		ASHEAD, UMHLALI, BHIDAKHONA PRIMARY, GLENDALE SAPS AND IG OFF ALONG THE ROAD.

		transport Department: Transport Province of KwaZulu-Natal		GAZETTE LGKZNG35-2023-NOV REGION: ALL
1)	Application Nun	nber: APP0162332	2)	Gazette Number: LGKZNG35-2023-NOV
3)	Applicant: NM N ID NO. 86070552 Association: DC		4)	Applicant Address: PO BOX 2544 UMHLALI 4390
5)	Existing Licence ID NO. NOT APF	e Holder: NOT APPLICABLE PLICABLE	6)	Existing Licence Holder Address: NOT APPLICABLE
7)	Type of applicat	ion: NEW OPERATING LICENCE	8)	Operating Licence Number: NOTAVAILABLE
9)	Vehicle Type: M	INIBUS	10)	1 X 15 (SEATED) + 0 (STANDING)
11)	Region: ILEMBE			
12.1	BALLITO VIA SH FROM BALLITO UMHLALI,SHAKA)047557 - SHAKASKRAAL - TONGAAT AKASKRAAL TO TONGAAT BUSINESS PARK TAXI RANK (PICK UP PASSENGERS) JO HEAD, COMPENSATION AND FRASERS AND DROPPING SERS, SHAKASHEAD, COMPENSATION, UMHLALI, SHAKAS	OFF IN TOW	N CENTRE AT TONGAAT TAXI RANK AND RETURN ALONG SAME
12.2	FROM BALLITO OCEAN DRIVE, S TOWNSHIP, GLE	SHEFFIELD DRIVE, MR474, N2 TO SHAKA'S HEAD, R102, UN	IHLALI VILLA	LIITO DRIVE, COMPENSATION BEACH ROAD, DOLPHIN CRESCENT, GE,R102 TO SHAKA KRAAL, NKOBONGO 2 TO STANGER TOWN CENTRE AND RETURN ALONG SAME ROUTE
12.3	FROM BALLITO BALLITO DRIVE,			AN DRIVE, DOLPHIN CRESCENT, COMPENSATION BEACH ROAD, N HIGHWAY TO TONGAAT TOWN CENTRE FOR DROP OFF AND
12.4	FROM BALLITO)047561 - BALLITO TO DURBAN BUSINESS PARK TAXI RANK,PICK UP,ALONG M4 SOUTH, D BALLITO BUSINESS PARK.	ZIMBALI (PI	CK UP) TO DURBAN CITY CENTRE PICK UP AND RETURN ALONG
12.5			/A ROAD,R3	4, TO "A" TAXI RANK DROPPING OFF ONLY AND RETURN EMPTY TO
12.6	2206LS2206LS00	0047564 - BALLITO TO DRIEFONTEIN		
		BUSINESS PARK TAXI RANK, PICK UP,SHAKASKRAAL TA O BALLITO BUSINESS PARK TAXI RANK.	XI RANK TO	DRIEFONTEIN (DROP OFF AND PICK UP) AND RETURN ALONG
12.7	FROM BALLITO)047565 - BALLITO TO GLENDALE BUSINESS PARK,PICKING UP AND DROPPING OFF ALON SAME ROUTE TO BALLITO BUSINESS PARK PICKING UP		ASHEAD, UMHLALI, BHIDAKHONA PRIMARY, GLENDALE SAPS AND NG OFF ALONG THE ROAD.

		transport Department: Transport Province of KwaZulu-Natal		GAZETTE LGKZNG35-2023-NOV REGION: ALL
1)	Application Num	iber: APP0162335	2)	Gazette Number: LGKZNG35-2023-NOV
3)	Applicant: SR K ID NO. 85041261 Association: DC		4)	Applicant Address: 16 STANHOPE CRESCENT RESERVOIR HILLS 4091
5)	Existing Licence ID NO. NOT APP	e Holder: NOT APPLICABLE LICABLE	6)	Existing Licence Holder Address: NOT APPLICABLE
7)	Type of applicat	ion: NEW OPERATING LICENCE	8)	Operating Licence Number: NOTAVAILABLE
9)	Vehicle Type: M	INIBUS	10)	1 X 13 (SEATED) + 0 (STANDING)
11)	Region: ILEMBE			
12.1	.1 2100JU2206LS10047557 - SHAKASKRAAL - TONGAAT BALLITO VIA SHAKASKRAAL TO TONGAAT FROM BALLITO BUSINESS PARK TAXI RANK (PICK UP PASSENGERS) JOIN R102 SHAKASKRAAL (PICKING UP AND DROPPING OFF) UMHLALI,SHAKAHEAD,COMPENSATION AND FRASERS AND DROPPING OFF IN TOWN CENTRE AT TONGAAT TAXI RANK AND RETURN ALONG SAME ROUTE TO FRASERS,SHAKASHEAD,COMPENSATION, UMHLALI, SHAKASKRAAL AND FINALLY TO BALLITO BUSINESS PARK TAXI RANK.			
12.2	FROM BALLITO E OCEAN DRIVE, S TOWNSHIP, GLEI	SHEFFIELD DRIVE, MR474, N2 TO SHAKA'S HEAD, R102, U	MHLALI VILLA	LIITO DRIVE, COMPENSATION BEACH ROAD, DOLPHIN CRESCENT, GE,R102 TO SHAKA KRAAL, NKOBONGO 2 TO STANGER TOWN CENTRE AND RETURN ALONG SAME ROUTE
12.3	FROM BALLITO E BALLITO DRIVE,	047558 - BALLITO TO TONGAAT 3USINESS PARK, NORTH ALONG N2,MR474,SHEFFIELD W4 SOUTH, ZIMBAL(PICK AND DROP) AND FINALLY AL THE SAME ROUTE.	DRIVE, OCEA	AN DRIVE, DOLPHIN CRESCENT, COMPENSATION BEACH ROAD, HIGHWAY TO TONGAAT TOWN CENTRE FOR DROP OFF AND
12.4	FROM BALLITO E	1047561 - BALLITO TO DURBAN BUSINESS PARK TAXI RANK,PICK UP,ALONG M4 SOUTH D BALLITO BUSINESS PARK.	H,ZIMBALI (PIC	CK UP) TO DURBAN CITY CENTRE PICK UP AND RETURN ALONG
12.5			WA ROAD,R34	4, TO "A" TAXI RANK DROPPING OFF ONLY AND RETURN EMPTY TO
12.6	2206LS2206LS00	047564 - BALLITO TO DRIEFONTEIN		
		BUSINESS PARK TAXI RANK, PICK UP,SHAKASKRAAL T) BALLITO BUSINESS PARK TAXI RANK.	AXI RANK TO	DRIEFONTEIN (DROP OFF AND PICK UP) AND RETURN ALONG
12.7	FROM BALLITO E	047565 - BALLITO TO GLENDALE 3USINESS PARK,PICKING UP AND DROPPING OFF ALO SAME ROUTE TO BALLITO BUSINESS PARK PICKING I		ASHEAD, UMHLALI, BHIDAKHONA PRIMARY, GLENDALE SAPS AND IG OFF ALONG THE ROAD.

		transport Department: Transport Province of KwaZulu-Natal		GAZETTE LGKZNG35-2023-NOV REGION: ALL
1)	Application Nun	nber: APP0166383	2)	Gazette Number: LGKZNG35-2023-NOV
3)	Applicant: SS M ID NO. 81081153 Association: NC	386081	4)	Applicant Address: PO BOX 266 UNDERBERG 3257
5)	Existing Licence ID NO. NOT APP	Bit Holder: NOT APPLICABLE	6)	Existing Licence Holder Address: NOT APPLICABLE
7)	Type of applicat	ion: NEW OPERATING LICENCE	8)	Operating Licence Number: LGKZN0404000064
9)	Vehicle Type: M	ETERED TAXI	10)	1 X 0-8 (SEATED) + 0 (STANDING)
11)	Region: UMGUN	IGUNDLOVU		
12.1	KZPRERC270799 KZN	97 - FROM OLD MAIN IN UNDERBERG TO POINTS	WITHIN A RADIUS (OF FIFTY KILOMETERS AND RETURN WITHIN THE PROVINCE OF

2		transport Department: Transport Province of KwaZulu-Natal		GAZETTE LGKZNG35-2023-NOV REGION: ALL
1)	Application Nur	nber: APP0166384	2)	Gazette Number: LGKZNG35-2023-NOV
3)	Applicant: DD K ID NO. 74061662 Association: NC	234080	4)	Applicant Address: P O BOX 266 UNDERBURG 3257
5)	Existing Licence ID NO. NOT APP	e Holder: NOT APPLICABLE PLICABLE	6)	Existing Licence Holder Address: NOT APPLICABLE
7)	Type of applicat	ion: NEW OPERATING LICENCE	8)	Operating Licence Number: LGKZN0404000058
9) 11)	Vehicle Type: M Region: UMGUN		10)	1 X 4 (SEATED) + 0 (STANDING)
12.1	KZNBRC601NS0	411201605 - FROM OLD MAIN IN UNDERBERG TO F	POINTS WITHIN A	RADIUS OF 50(FIFTY) KILOMETRES THEREFROM AND RETURN.

		transport Department: Transport Province of KwaZulu-Natal		GAZETTE LGKZNG35-2023-NOV REGION: ALL
1)	Application Nun	nber: APP0166378	2)	Gazette Number: LGKZNG35-2023-NOV
3)	Applicant: MM M ID NO. 79112453 Association: NC	305082	4)	Applicant Address: P O BOX 266 UNDERBERG 3257
5)	Existing Licence ID NO. NOT APP	e Holder: NOT APPLICABLE PLICABLE	6)	Existing Licence Holder Address: NOT APPLICABLE
7)	Type of applicat	ion: NEW OPERATING LICENCE	8)	Operating Licence Number: LGKZN0404000063
9)	Vehicle Type: M	ETERED TAXI	10)	1 X 0-8 (SEATED) + 0 (STANDING)
11)	Region: UMGUN	IGUNDLOVU		
12.1	KZPRERC270814	44 - FROM OLD MAIN IN UNDERBERG TO POINTS	WITHIN A RADIUS (OF 50 FIFTY KILOMETERS AND RETRUN WITHIN PROVINCE OF KZN.

		transport Department: Transport Province of KwaZulu-Natal		GAZETTE LGKZNG35-2023-NOV REGION: ALL
1)	Application Nun	nber: APP0165721	2)	Gazette Number: LGKZNG35-2023-NOV
3)	Applicant: EM K ID NO. 81082753 Association: NC	317082	4)	Applicant Address: 480384 SMERO LOCATION WARD 20 PMB 3201
5)	Existing Licence ID NO. NOT APF	e Holder: NOT APPLICABLE PLICABLE	6)	Existing Licence Holder Address: NOT APPLICABLE
7)	Type of applicat	ion: NEW OPERATING LICENCE	8)	Operating Licence Number: NOTAVAILABLE
9)	Vehicle Type: M	ETERED TAXI	10)	1 X 0-8 (SEATED) + 0 (STANDING)
11)	Region: UMGUN	IGUNDLOVU		
12.1	KZPRERC28137	88 - FROM PIETERMARITZ STREET ADJACENT RE	HINO SUPERMARKE	T TO 50 (FIFTY) KILOMETRES RADIUS AND RETURN.

		transport Department: Transport Province of KwaZulu-Natal		GAZETTE LGKZNG35-2023-NOV REGION: ALL
1)	Application Nun	nber: APP0165726	2)	Gazette Number: LGKZNG35-2023-NOV
3)	Applicant: K MN ID NO. 90061457 Association: NC	757082	4)	Applicant Address: 35 ADELAAR RD EASTWOOD PMB 3201
5)	Existing Licence ID NO. NOT APP	e Holder: NOT APPLICABLE LICABLE	6)	Existing Licence Holder Address: NOT APPLICABLE
7)	Type of applicat	ion: NEW OPERATING LICENCE	8)	Operating Licence Number: NOTAVAILABLE
9)	Vehicle Type: M	ETERED TAXI	10)	1 X 0-8 (SEATED) + 0 (STANDING)
11)	Region: UMGUN	IGUNDLOVU		
12.1		62 - FROM CHURCH STREET ADJACENT FREEDC RECT AND RETURN.	OM SQUARE PARK, F	PIETERMARITZBURG WITHIN THE RADIUS OF 50 (FIFTY)

		transport Department: Transport Province of KwaZulu-Natal		GAZETTE LGKZNG35-2023-NOV REGION: ALL
1)	Application Nun	nber: APP0165867	2)	Gazette Number: LGKZNG35-2023-NOV
3)	Applicant: ZF M ID NO. 81031004 Association: NC	15086	4)	Applicant Address: P.O BOX799 NEWCASTLE 2940
5)	Existing Licence ID NO. NOT APF	B Holder: NOT APPLICABLE LICABLE	6)	Existing Licence Holder Address: NOT APPLICABLE
7)	Type of applicat	ion: NEW OPERATING LICENCE	8)	Operating Licence Number: NOTAVAILABLE
9) 11)	Vehicle Type: M Region: AMAJU		10)	1 X 0-8 (SEATED) + 0 (STANDING)
12.1	KZPRERC294942	20 - FROM R1385 SECTION 7, MADADENI TO THE P	OINTS WITHIN 50P	KM RADIUS.

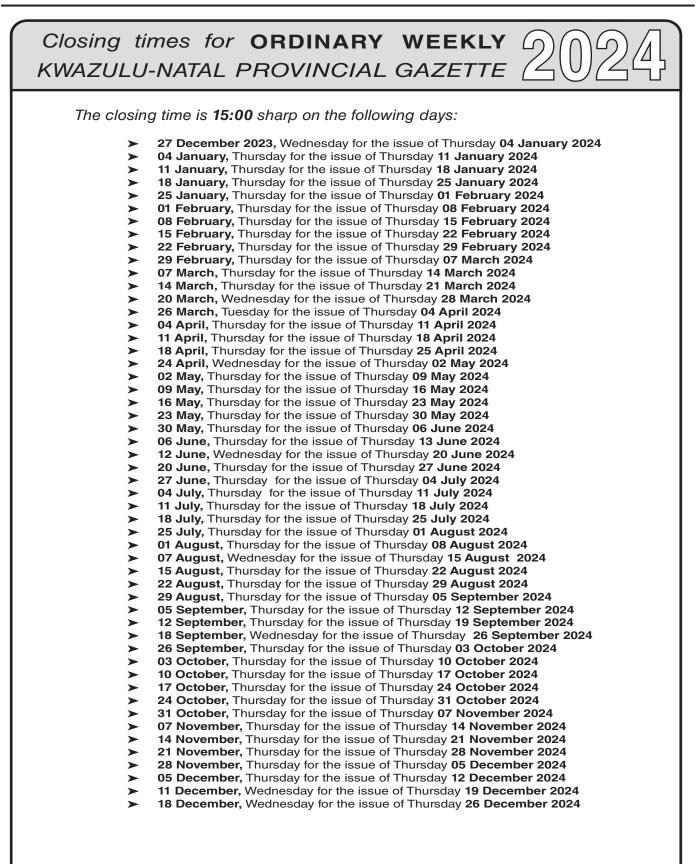
		transport Department: Transport Province of KwaZulu-Natal		GAZETTE LGKZNG35-2023-NOV REGION: ALL
1)	Application Nun	nber: APP0165729	2)	Gazette Number: LGKZNG35-2023-NOV
3)	Applicant: K MN ID NO. 90061457 Association: NC	757082	4)	Applicant Address: 35 ADELAAR RD EASTWOOD PMB 3201
5)	Existing Licence ID NO. NOT APP	e Holder: NOT APPLICABLE PLICABLE	6)	Existing Licence Holder Address: NOT APPLICABLE
7)	Type of applicat	ion: NEW OPERATING LICENCE	8)	Operating Licence Number: NOTAVAILABLE
9)	Vehicle Type: M	ETERED TAXI	10)	1 X 0-8 (SEATED) + 0 (STANDING)
11)	Region: UMGUN	IGUNDLOVU		
12.1		62 - FROM CHURCH STREET ADJACENT FREEDO RECT AND RETURN.	M SQUARE PARK, F	PIETERMARITZBURG WITHIN THE RADIUS OF 50 (FIFTY)

	transport Department: Transport Province of KwaZulu-Natal	GAZETTE LGKZNG35-2023-NOV REGION: ALL
1)	Application Number: APP0165674	2) Gazette Number: LGKZNG35-2023-NOV
3)	Applicant: ZP NHLEKO ID NO. 8207030486081 Association: NOT AVAILABLE	4) Applicant Address: P.O BOX 651 PAULPIETERSBURG 3180
5)	Existing Licence Holder: NOT APPLICABLE ID NO. NOT APPLICABLE	6) Existing Licence Holder Address: NOT APPLICABLE
7)	Type of application: NEW OPERATING LICENCE	8) Operating Licence Number: NOTAVAILABLE
9)	Vehicle Type: OTHER	10) 1 X 6 (SEATED) + 0 (STANDING)
11)	Region: UTHUKELA	
12.1	THOLAKELE LOCATION, PAULPIETERSBURG TO PAULP FROM HOME AT THOLAKELE LOCATION, PAULPIETERS JIYANE HOUSE PROCEED TO KWA-NKOSI HOUSE TO P XABA HOUSE TO PICK UP 1 CHILD THEN I GO STRAIGH	ETERSBURG PRIMARY SCHOOL URG TURN LEFT TO JOIN D1888 AT THOLAKELE LOCATION GOING TO PICK UP 2 CHILDREN AT X: UP 2 CHILDREN THEN GO TO KWA-DLAMINI TO PICK UP 1 CHILD AND CONTINUE TO KWA- AFTER 2KM TURN LEFT TO JOIN PIENSRAND ROAD TO TOWN THEN AFTER 17KM ON THE T- RG TOWN AT A 4 WAY STOP TURN LEFT TO JOIN MAARCHALK STREET TO DROP OFF ALL

		transport Department: Transport Province of KwaZulu-Natal		GAZETTE LGKZNG35-2023-NOV REGION: ALL
1)	Application Nun	nber: APP0165392	2)	Gazette Number: LGKZNG35-2023-NOV
3)	Applicant: TR K ID NO. 73080559 Association: NC	997084	4)	Applicant Address: L 404 SECTION 7 MADADENI 2951
5)	Existing Licence ID NO. NOT APF	9 Holder: NOT APPLICABLE 2LICABLE	6)	Existing Licence Holder Address: NOT APPLICABLE
7)	Type of applicat	ion: NEW OPERATING LICENCE	8)	Operating Licence Number: NOTAVAILABLE
9)	Vehicle Type: O	THER	10)	1 X 6 (SEATED) + 0 (STANDING)
11)	Region: AMAJU	BA		
12.1	HOUSE L404 SE STARTING AT H MADADENI TO F STRAIGHT TO J STRAIGHT TO J STRAIGHT TO J STRAIGHT TO J STRAIGHT TO 4 5 MADADENI TO DROP OFF 3 LE/ THE STOP SIGN STRAIGHT TURK	VICK UP 1 LEARNER, DRIVE STRAIGHT FROM L SECT WAY STOP AND TURN RIGHT TO BLAAUBOSCH DRIV DIN MD5 ROAD, DRIVE STRAIGHT TURN LEFT ONTO I HE STOP SIGN TURN RIGHT DRIVE STRAIGHT AND A TO HOUSE M1059 SECTION TO MADADENI TO PICK (WAY STOP AND TURN LEFT TO L SECTION 7 MADAD PICK UP 1 LEARNER, DRIVE STRAIGHT BACK TO MD RANERS DRIVE STRAIGHT TURN LEFT ONTO LOCAL	DRIVE STRAIGH ION 7 MADADEN (E STRAIGHT TU LOCAL STREET I GAIN TURN LEF JP 2 LEARNERS ENI, DRIVE STR J5 ROAD TO 4 W/ STREET DRIVE S T TURN LEFT JO Y SCHOOL TO DI	

		transport Department: Transport Province of KwaZulu-Natal		GAZETTE LGKZNG35-2023-NOV REGION: ALL
1)	Application Nun	nber: APP0162764	2)	Gazette Number: LGKZNG35-2023-NOV
3)	Applicant: TP NGEMA ID NO. 5201105814080 Association: NOT AVAILABLE		4)	Applicant Address: LOT 3450 INKULULEKO DRIVE WATERLOO 4319
5)	Existing Licence ID NO. NOT APP	e Holder: NOT APPLICABLE 'LICABLE	6)	Existing Licence Holder Address: NOT APPLICABLE
7)	Type of applicat	ion: NEW OPERATING LICENCE	8)	Operating Licence Number: NOTAVAILABLE
9)	Vehicle Type: OTHER		10)	1 X 0 (SEATED)
11)	Region: ETHEKWENI AND ILEMBE			
12.1	KZPRERC2948979 - SCHOLARS AND THEIR PERSONAL EFFECTS: HOUSE NO. LOT 3450 NKULULEKO DRIVE, WATERLOO TO UMHLOTI PRIMARY SCHOOL THE VEHICLE START AT HOME HOUSE NO. LOT 3450 NKULULEKO DRIVE WATERLOO, TURN LEFT TO JOIN NKULULEKO DRIVE TO PICK UP 2 LEARNERS AT HOUSE NO. LOT 3456 THEN PROCEED AND TURN RIGHT TO PINEAPPLE STREET THEN PICK UP 3 LEARNERS AT HOUSE NO. LOT 3463 TURN LEFT TO MULBERRY STREET THEN PICK UP 3 LEARNERS AT HOUSE NO. LOT 3469 TURN RIGHT TO PRICKLEPEAR ROAD PICK UP 2 LEANERS THEN PROCEED, TURN RIGHT TO CROCODILE ROAD PICK UP 3 LEARNERS AT HOUSE NO. PROCEED STRAIGHT THEN PICK UP 2 LEARNERS AT HOUSE NO. LOT 3478 THEN PROCEED STRAIGHT THEN TURN LEFT TO JABU NGCOBO DRIVE (M27) PROCEED PASS BP WATERLOO PROCEED W1TH M27, PROCEED AND TURN LEFT TO JOIN R102 THEN TURN RIGHT THEN PROCEED STRAIGHT MAXI RANK, PROCEED THEN TURN RIGHT TO MR99 RTE THEN PROCEED STRAIGHT UNTIL TURNING RIGHT TO BARRS FLAT ROAD PROCEED THEN REACH UMHLOTI PRIMARY SCHOOL AND DROP OFF ALL THE LEARNERS. THEN GO BACK TO PARK THE VEHICLE AND WAIT FOR SCHOOL DEPARTURE ANS USE THE SAME ROUTE IN THE AFTERNOON WHEN PICKING THEM UP FROM SCHOOL TO DROP THEM OFF AT THEIR HOMES.			

282 No. 2640



Printed by and obtainable from the Government Printer, Bosman Street, Private Bag X85, Pretoria, 0001. Contact Centre Tel: 012-748 6200. eMail: info.egazette@gpw.gov.za Publications: Tel: (012) 748 6053, 748 6061, 748 6065