

KwaZulu-Natal Province KwaZulu-Natal Provinsie

ISIFUNDAZWE SAKWAZULU-NATALI


Provincial Gazette • Provinsiale Koerant • Igazethi Yesifundazwe

(Registered at the post office as a newspaper) • (As 'n nuusblad by die poskantoor geregistreer) (Irejistiwee njengephephandaba eposihhovisi)

Vol: 18

PIETERMARITZBURG 21 MARCH 2024 21 MAART 2024

No: 2667



IMPORTANT NOTICE:

THE GOVERNMENT PRINTING WORKS WILL NOT BE HELD RESPONSIBLE FOR ANY ERRORS THAT MIGHT OCCUR DUE TO THE SUBMISSION OF INCOMPLETE / INCORRECT / ILLEGIBLE COPY.

No future queries will be handled in connection with the above.

Contents

| No. | | Gazette No. | Page No. |
|-----|---|----------------|-------------|
| | GENERAL NOTICES • ALGEMENE KENNISGEWINGS | | |
| 95 | KwaZulu-Natal Amafa and Research Institute Act, Act No. 5 of 2018: The KwaZulu-Natal Amafa and Research Institurte hereby gives notice of amendment to the below schedule of fees and fines, issued in terms of Section 24 (1)(d) and Section 24(1)(e) of the Act: The amendment will come into effect as from 1 April 2024 | 2667 | 3 |
| | PROVINCIAL NOTICES • PROVINSIALE KENNISGEWINGS | | |
| 673 | Local Government Municipal Property Rates Act (6/2004): Public notice calling for inspection of | | |
| | Supplementary Valuation Roll No. 1 and lodging of objections | 2667 | 8 |
| 674 | Road Carrier Permits: KwaZulu-Natal | 2667 | 9 |

GENERAL NOTICES • ALGEMENE KENNISGEWINGS

GENERAL NOTICE 95 OF 2024

The KwaZulu-Natal Amafa and Research Institute hereby gives notice of amendment to the below schedule of fees and fines, issued in terms of section 24(1)(d) and section 24(1)(e) of the KwaZulu-Natal Amafa and Research Institute Act, Act No. 5 of 2018. The amendment will come into effect as from 1 April 2024.

SCHEDULE

Fees

[Section 24(1)(d) and 24(1)(e)]

The fees payable to the KwaZulu-Natal Amafa and Research Institute in respect of applications or approvals are prescribed in the table below:

| Category of Application | Application fee Payable |
|---|-------------------------|
| | |
| Applications in terms of section 37(1)(a), section 44(1 | l) and 45(1): |
| Administration Fee | R800 |
| Permit Renewal or Extension | R800 |
| Permit Fee | |
| Where the value of the project: | |
| Is under R50 000 | NIL |
| Exceeds R50 000 but does not exceed R300 000 | R1500 |
| Exceeds R300 000 but does not exceed R1 000 000 | R2500 |
| Exceeds R1 000 000 but does not exceed R5 000 000 | R5000 |
| Exceeds R5 000 000 | R10 000 |
| Applications in terms of: | |

| Section 38 | R800 |
|--|--------------------|
| Section 39(1) | R800 |
| Section 40(1) | R800 |
| Section 40(4) | R800 |
| Section 40(5) | R800 |
| Section 40(8) | R800 |
| Section 41(1) | R10 000 |
| Section 49(1) | R800 |
| Comment in terms of: | |
| Comment in terms of: | R10 000 |
| Comment in terms of: Section 41(8) | |
| Comment in terms of: | R10 000 R10 000 |
| Comment in terms of: Section 41(8) Application for review of, amendment to or setting aside | |
| Comment in terms of: Section 41(8) Application for review of, amendment to or setting aside of a decision. | |
| Comment in terms of: Section 41(8) Application for review of, amendment to or setting aside of a decision. The fee is levied to cover: | |
| Comment in terms of: Section 41(8) Application for review of, amendment to or setting aside of a decision. The fee is levied to cover: 1. administrative costs; | |

The fees payable to the KwaZulu-Natal Amafa and Research Institute in respect of venue hire, accomodation and entrance to sites, filming and photography are prescribed in the table below

| CENTRE/SITE NAME | FEE | | |
|-------------------------------------|-----|----------------|----------|
| KwaZulu Cultural Museum Precinct | | Se | t-up |
| Arena Hire | | Hourly rate | R350.00 |
| | | Daily rate | R1000.00 |
| | | Eve | nt day |
| | | Hourly rate | R1000.00 |
| | | Daily rate | R3000.00 |
| | | | |

| uMgungundlovu Multi-media Centre • Conference Room • Kitchen • Auditorium JK Ngubane Research Centre • Venue Hire (Hall) • Accommodation | R4000.00 R1000.00 R500.00 per person in a flat |
|---|--|
| Isandlwana Heritage Centre Battlefield venue hire Accommodation | R300.00 per person sharing R100.00 per child/learner R2500.00 R200.00 per person and R100.00 per child/learner |
| Entrance Fees for all the centres and sites | SA nationals / African passport holders: |
| | Adult – R40.00 Child under 12 – R20.00, Learners in school uniform - free |
| | Pensioner/Student – R20.00 Other nationals |
| | Adult – R70.00 Child under 12 years – R40.00 |
| Filming fee at all the centres/sites | R15000.00 per day |
| Setting up and packing Photography | R3000.00 R500.00 |

The fines payable to the KwaZulu-Natal Amafa and Research Institute in respect of contraventions are prescribed in the table below

| Failure to obtain approval in terms of | R10 000 |
|--|---------|
| sections: | |
| 37(1)(a) | |
| 38 | |
| 39(1) | |
| 40(1) | |

6 No. 2667

| 40(4) | |
|--|---------|
| 40(5) | |
| 40(8) | |
| 41(1) | |
| 44(1) | |
| 45(1) | |
| 49(1) | |
| Commencement with work prior to | R10 000 |
| approval being obtained in terms of | |
| sections: | |
| 37(1)(a) | |
| 38 | |
| 39(1) | |
| 40(1) | |
| 40(4) | |
| 40(5) | |
| 40(8) | |
| 41(1) | |
| 44(1) | |
| 45(1) | |
| 49(1) | |
| Failure to comply with the terms of an | R10 000 |
| approval or permit granted | |

A waiver or reduction of fees may be granted to indigent applicants. A written motivation, together with supporting documentation must be addressed to the Head of Secretariat and Administration of the Institute at:

ceo@amafainstitute.org.za

The decision of the Head of Secretariat and Administration in respect of any request for waiver or reduction of fees will be final.

Given under my hand at Pietermaritzburg on this 3rd day of August, Two

Thousand and Twenty-Three.


Dr Mxolisi Dlamuka

In my capacity as interim Accounting Authority of the KwaZulu-Natal Amafa and Research

Institute

PROVINCIAL NOTICES • PROVINSIALE KENNISGEWINGS

PROVINCIAL NOTICE 673 OF 2024



UBUHLEBEZWE MUNICIPALITY MUNICIPAL NOTICE

PUBLIC NOTICE

CALLING FOR INSPECTION OF SUPPLEMENTARY VALUATION ROLL NO.1 AND LODGING OF OBJECTIONS.

Notice is hereby given in terms of Section 49(1)(a)(i) of the Local Government Municipal Property Rates Act, of 2004 (Act No.6 of 2004), hereinafter referred to as the "Act", that the supplementary valuation roll no.1 for the financial years 1 July 2023 to 30 June 2028 is open for public inspection at the municipal offices (Rates Department), 29 Margaret, Ixopo, during office hours from 08:00 to 16:00 Monday to Friday from **14 March 2024** *to 30 April 2024*.

Notice is hereby given in terms of Section 49(1)(c) of the Act that the Municipal Manager serve, by ordinary mail or, if appropriate, in accordance with Section 115 of the Municipal Systems Act, on every owner of property listed in the valuation roll a copy of the notice referred to above together with an extract of the valuation roll pertaining to that owner's property.

For enquiries, please contact 039 834 7700 or e-mail: ssityata@ubuhlebezwe.gov.za

MR ME MKHIZE MUNICIPAL MANAGER UBUHLEBEZWE MUNICIPALITY PO BOX 132 IXOPO 3276

PROVINCIAL NOTICE 674 OF 2024

| | | transport Department: Transport Province of KwaZulu-Natal | | GAZETTE LGKZNG46-2024-FEB REGION: ALL |
|------|--|--|-----|--|
| 1) | Application Num | iber: APP0154746 | 2) | Gazette Number: LGKZNG46-2024-FEB |
| · / | Applicant: MA M ID NO. 75092564 Association: MC | | 4) | Applicant Address: PO BOX 1064 EMONDLO |
| | Existing Licence ID NO. NOT APP | e Holder: NOT APPLICABLE LICABLE | 6) | 3105 Existing Licence Holder Address: NOT APPLICABLE |
| 7) | Type of applicat | ion: ADD AUTHORISATIONS/ROUTES | 8) | Operating Licence Number: LGKZN0803000403 |
| 9) | Vehicle Type: M | INIBUS | 10) | 1 X 15 (SEATED) + 0 (STANDING) |
| 11) | Region: ZULULA | ND | | |
| 12.1 | KZPRERC2951870 - MONDLO TO NGUNJINI FROM MONDLO TAXI RANK, TURN RIGHT INTO P463, PASS MUSLIM MOSQUE ON THE LEFT, PROCEED TOWARDS BLOCK A&C, PASS LINDUMTHETHO PRIMARY ON THE LEFT, PROCEED STRAIGHT TOWARDS BHEKUMTHETHO CLINIC ON THE LEFT, ON THE WAY THERE IS PICKING UP AND DROPPING OFF OF PASSENGERS, TURN LEFT TO 3105 STREET, PROCEED TOWARDS BLOCK C, CROSS THE RIVER PROCEED STRAIGHT MAKE A U-TURN AT KWA-NDABA STORE AND RETURN WITH 3105 STREET, VILLAGE ROAD. TURN LEFT TO P463 TOWARDS NGUNJINI LOCATION, TURN RIGHT TO TOWARDS NGUNJINI LOCATION AND PROCEED STRAIGHT TOWARDS MAKHULUWE AGRICULTURAL CO-OPERATIVE AND RETURN BACK THE SAME ROAD, TURN LEFT TO 7463 PROCEED STRAIGHT TOWARDS BHEKUMTHETHO CLINIC ON THE LEFT AND TURN RIGHT AT ZAMA STORE TOWARDS GOQO PRIMARY SCHOOL, PROCEED STRAIGHT TOWARDS BHEKUMTHETHO CLINIC ON THE LEFT AND TURN RIGHT AT ZAMA STORE TOWARDS ROAD, TURN LEFT TO P463 PROCEED STRAIGHT TOWARDS BHEKUMTHETHO CLINIC ON THE LEFT AND TURN RIGHT AT ZAMA STORE TOWARDS ROAD, PRIMARY SCHOOL, PROCEED STRAIGHT TOWARDS SHEKUMTHETHO CLINIC ON THE LEFT AND TURN RIGHT AT ZAMA STORE TOWARDS ROAD PRIMARY SCHOOL, PROCEED STRAIGHT TOWARDS KAZIGADE LIQUOR STORE WHILE PICKING UP AND DROPPING OFF PASSENGERS, TURN RIGHT AND CROSS GOQO RIVER, TURN LEFT AT KWA-BALELE AREA TOWARDS XOSHINDLALA AGRICULTURAL PROJECT ON THE LEFT, TURN LEFT PROCEED STRAIGHT TO NKOTHENI STORE, AT THE T-JUNCTION TURN LEFT TO GOBINSIMBI STREET, TURN LEFT TO P463 PROCEED STRAIGHT AND TURN RIGHT BACK TO MONDLO TAXI RANK. | | | |
| 12.2 | 2 KZPRERC2951919 - MONDLO TO KWA-MABONE FROM MONDLO TAXI RANK TURN LEFT TO PASS TURN RIGHT TO GOBINSIMBI STREET TOWARDS KWA-MHLABA AND MONDLO TUSONG CENTRE, PROCEED STRAIGHT TOWARDS TOP-SHAYELA, PASS LIFE OF CHRIST CHURCH, PROCEED TOWARDS MONDLO SPORTS GROUND, POLICE STATION AND MSHOKOBEZI BUS STOP, PROCEED TOWARDS MONDLO WATER WORKS STRAIGHT WITH P258 WHILE PICKING UP AND DROPPING OFF PASSENGERS. TURN LEFT TO LIB48 TOWARDS KWA-MABONE LOCATION, PROCEED STARIGHT UNTIL NHLOKOMO PRIMARY SCHOOL DROP OFF AND PICK UP PASSENGERS THEN MAKE A U-TURN THE SAME ROAD, TURN RIGHT AND REJOIN P258 PROCEED STRAIGHT THE SAME ROUTE, TURN LEFT TO B-SECTION, PASS EZIBHANYINI STORE, TURN LEFT TO EMATSHOTSHOMBENI LOCATION TOWARDS MASHININI STORE PROCEED STRAIGHT AND MAKE A U-TURN AT THE END OF THE ROAD WHILE PICKING UP AND DROPPING OFF PASSENGERS, TURN LEFT AND PROCEED STRAIGHT TO GOBINSIMBI STREET OR TURN LEFT TO MAYIS KUNENE DRIVE, TURN RIGHT TO NKOMAZI DRIVE, TURN RIGHT TOWARDS MONDLO WELFARE, PASS ISOLOMUZI HIGH SCHOOL, TURN LEFT TO MAYIS KUNENE DRIVE, TURN RIGHT TO NKOMAZI DRIVE, TURN RIGHT TOWARDS MONDLO WELFARE, PASS ISOLOMUZI HIGH SCHOOL, TURN LEFT TO MARDS ELANGENI BUTCHERY NEXT TO EMANUELLE CHURCH, MONDLO LIBRARY AND MONDLO CLINIC NO.2, TURN LEFT JOIN GOBINSIMBI STREET AND RETURN D KETURN TO MANK. | | | |
| 12.3 | KZPRERC2951968 - MONDLO TO MKHUMBANE/MBUZILAND FROM MONDLO TAXI RANK TURN RIGHT TO P463, TURN RIGHT NGWANE STREET, TURN RIGHT TO KWA- JIYANE, TURN LEFT TO MKHUMBANE LOCATION, PROCEED STRAIGHT TOWARDS ROBOT STORE, TURN RIGHT GOBINSIMBI STREET, PROCEED STRAIGHT TURN LEFT AND ENTER MONDLO MALL DROP OFF AND PICK UP PASSENGERS, EXIT THE MONDLO MALL, TURN LEFT TO REJOIN GOBINSIMBI STREET, TURN RIGHT TO P463 PROCEED STRAIGHT AND TURN RIGHT TO MONDLO TAXI RANK. | | | |
| 12.4 | KZPRERC2952017 - MONDLO TO MONDLO MALL FROM MONDLO TAXI RANK TURN LEFT TO P463, TURN LEFT TO GOBINSIMBI STREET, TURN RIGHT AT THE LUTHERAN CHURCH TOWARDS MONDLO BAZAAR, TURN LEFT TO KHOKHOBA ROAD CURVE LEFT TOWARDS INDUMISO CRECHE AT THE T-JUNCTION TURN LEFT TOWARDS ZUNGU TRUCK DEPOT, TURN RIGHT ENTER MONDLO MALL DROP OFF AND PICK UP PASSENGERS AND RETURN TO MONDLO TAXI RANK USING THE SAME ROAD OR EXIT MONDLO MALL AND TURN LEFT TO GOBINSIMBI STREET TURN RIGHT TO P463 AND TRUN RIGHT ENTER MONDLO TAXI RANK, ON THE WAY TO AND FROM MONDLO MALL THER IS PICKING UP AND DROPPING OFF OF PASSENGERS. | | | |
| 12.5 | KZPRERC2952066 - MONDLO TO MONDLO D-BLOCK FROM MONDLO TAXI RANK TURN LEFT TO P463, PROCEED STRAIGHT, TURN RIGHT TO GOBINSIMBI STREET, TURN LEFT TO TOWARDS KWA- CHIINSWARE CEMETERY PROCEED STRAIGHT, TURN RIGHT KWA ZUNGU PROCEED STRAIGHT TOWARDS ISIKHIYE HIGH SCHOOL, TURN RIGHT TOWARDS PHEMBUKUTHULA PRIMARY SCHOOL, TURN LEFT TOWARDS LETHIMPLO CARE CENTRE, PROCEED STRAIGHT, TURN RIGHT TO GOBINSIMBI STREET PROCEED STRAIGHT TOWARDS KHONDLO SECONDARY SCHOOL WHILE PICKING UP AND DROPPING OFF PASSENGERS TURN LEFT TO P463 AND TURN RIGHT TO MONDLO TAXI RANK. | | | |

| | transport Department: Transport Province of KwaZulu-Natal | | GAZETTE LGKZNG46-2024-FEB REGION: ALL |
|------|---|---|--|
| 1) | Application Number: APP0155489 | 2) | Gazette Number: LGKZNG46-2024-FEB |
| 3) | Applicant: PJN ZONDO ID NO. 7210240560084 Association: MONDLO & DISTRICT TAXI OWNERS ASSOCIATION | 4) | Applicant Address: PO BOX 42 EMONDLO 3105 |
| 5) | Existing Licence Holder: NOT APPLICABLE ID NO. NOT APPLICABLE | 6) | Existing Licence Holder Address: NOT APPLICABLE |
| 7) | Type of application: ADD AUTHORISATIONS/ROUTES | 8) | Operating Licence Number: LGKZN0803001111 |
| 9) | Vehicle Type: MINIBUS | 10) | 1 X 15 (SEATED) + 0 (STANDING) |
| 11) | Region: ZULULAND | | |
| 12.1 | K2PRERC2951870 - MONDLO TO NGUNJINI FROM MONDLO TAXI RANK, TURN RIGHT INTO P463, PASS MUSLIM MOS PRIMARY ON THE LEFT, PROCEED STRAIGHT TOWARDS BHEKUMTHETI OFF OF PASSENGERS, TURN LEFT TO 3105 STREET, PROCEED TOWAR KWA-NDABA STORE AND RETURN WITH 3105 STREET/ VILLAGE ROAD. T TOWARDS NGUNJINI LOCATION AND PROCEED STRAIGHT TOWARDS MEKUMTH GOQO PRIMARY SCHOOL, PROCEED STRAIGHT TOWARDS KWAZIGADE RIGHT AND CROSS GOOQ RIVER, TURN LEFT AT KWA-BALELE AREA TO PROCEED STRAIGHT, TURN RIGHT TO KKOTHENI STORE, AT THE T-JUN STRAIGHT AND TURN RIGHT BACK TO MONDLO TAXI RANK. | HO CLINIC (DS BLOCK (TURN LEFT IAKHULUWE IETHO CLIN E LIQUOR ST WARDS XO | DN THE LEFT, ON THE WAY THERE IS PICKING UP AND DROPPING , CROSS THE RIVER PROCEED STRAIGHT MAKE A U-TURN AT TO P463 TOWARDS NGUNJINI LOCATION, TURN RIGHT TO AGRICULTURAL CO-OPERATIVE AND RETURN BACK THE SAME IC ON THE LEFT AND TURN RIGHT AT ZAMA STORE TOWARDS ORE WHILE PICKING UP AND DROPPING OFF PASSENGERS, TURN SHINDLALA AGRICULTURAL PROJECT ON THE LEFT, TURN LEFT |
| 12.2 | K2PREFC2951919 - MONDLO TO KWA-MABONE FROM MONDLO TAXI RANK TURN LEFT TO P463, TURN RIGHT TO GOBIN PROCEED STRAIGHT TOWARDS TOP-SHAYELA, PASS LIFE OF CHRIST (AND MSHOKOBEZI BUS STOP, PROCEED TOWARDS KMA-MABONE LOCATIO PASSENGERS. TURN LEFT TO L1848 TOWARDS KWA-MABONE LOCATIO PICK UP PASSENGERS THEN MAKE A U-TURN THE SAME ROAD, TURN F TO B-SECTION, PASS EZIBHANYINI STORE, TURN LEFT TO EMATSHOTS MAKE A U-TURN AT THE END OF THE ROAD WHILE PICKING UP AND DR GOBINSIMBI STREET OR TURN LEFT TO MAVIS KUNENE DRIVE, TURN R ISOLOMUZI HIGH SCHOOL, TURN LEFT TOWARDS ELANGENI BUTCHER NO.2, TURN LEFT JOIN GOBINSIMBI STREET AND RETURN TO MONDLO | CHURCH, PF VORKS STR/ N, PROCEE RIGHT AND HOMBENI L OPPING OF NGHT TO NK Y NEXT TO I | NOCEED TOWARDS MONDLO SPORTS GROUND, POLICE STATION AIGHT WITH P258 WHILE PICKING UP AND DROPPING OFF D STARIGHT UNTIL NHLOKOMO PRIMARY SCHOOL DROP OFF AND REJOIN P258 PROCEED STRAIGHT THE SAME ROUTE, TURN LEFT OCATION TOWARDS MASHININI STORE PROCEED STRAIGHT AND F PASSENGERS, TURN LEFT AND PROCEED STRAIGHT TO JOIN OMAZI DRIVE, TURN RIGHT TOWARDS MONDLO WELFARE, PASS MANUELLE CHURCH, MONDLO LIBRARY AND MONDLO CLINIC |
| 12.3 | KZPRERC2951968 - MONDLO TO MKHUMBANE/MBUZILAND FROM MONDLO TAXI RANK TURN RIGHT TO P463, TURN RIGHT NGWANI LOCATION, PROCEED STRAIGHT TOWARDS ROBOT STORE, TURN RIGH MALL DROP OFF AND PICK UP PASSENGERS, EXIT THE MONDLO MALL, STRAIGHT AND TURN RIGHT TO MONDLO TAXI RANK. | IT GOBINSIN | IBI STREET, PROCEED STRAIGHT TURN LEFT AND ENTER MONDLO |
| 12.4 | KZPRERC2952017 - MONDLO TO MONDLO MALL FROM MONDLO TAXI RANK TURN LEFT TO P463, TURN LEFT TO GOBINS BAZAAR, TURN LEFT TO KHOKHOBA ROAD CURVE LEFT TOWARDS INDI DEPOT, TURN RIGHT ENTER MONDLO MALL DROP OFF AND PICK UP PA EXIT MONDLO MALL AND TURN LEFT TO GOBINSIMBI STREET TURN RIG AND FROM MONDLO MALL THERE IS PICKING UP AND DROPPING OFF C | UMISO CRE ASSENGERS GHT TO P463 | CHE AT THE T-JUNCTION TURN LEFT TOWARDS ZUNGU TRUCK & AND RETURN TO MONDLO TAXI RANK USING THE SAME ROAD OR & AND TRUN RIGHT ENTER MONDLO TAXI RANK, ON THE WAY TO |
| 12.5 | KZPRERC2952066 - MONDLO TO MONDLO D-BLOCK FROM MONDLO TAXI RANK TURN LEFT TO P463, PROCEED STRAIGHT, CHIINSWANE CEMETERY PROCEED STRAIGHT, TURN RIGHT KWA ZUNC TOWARDS PHEMBUKUTHULA PRIMARY SCHOOL, TURN LEFT TOWARDS GOBINSIMBI STREET PROCEED STRAIGHT TOWARDS KHONDLO SECON LEFT TO P463 AND TURN RIGHT TO MONDLO TAXI RANK. | GU PROCEE | D STRAIGHT TOWARDS ISIKHIYE HIGH SCHOOL, TURN RIGHT O CARE CENTRE, PROCEED STRAIGHT, TURN RIGHT TO |

| | | transport Department: Transport Province of KwaZulu-Natal | | GAZETTE LGKZNG46-2024-FEB REGION: ALL |
|------|--|--|-----------------------|---|
| 1) | Application Nun | nber: APP0158827 | 2) | Gazette Number: LGKZNG46-2024-FEB |
| 3) | Applicant: PC S ID NO. 80103053 Association: FC | | 4) | Applicant Address: P O BOX 22709 ISIPINGO 4110 |
| 5) | Existing Licence ID NO. NOT APF | e Holder: NOT APPLICABLE PLICABLE | 6) | Existing Licence Holder Address: NOT APPLICABLE |
| 7) | Type of applicat | tion: NEW OPERATING LICENCE | 8) | Operating Licence Number: LGKZN1103000104 |
| 9) | Vehicle Type: M | INIBUS | 10) | 1 X 15 (SEATED) + 0 (STANDING) |
| 11) | Region: NINGIZ | MU 1 | | |
| 12.1 | FROM ISIPINGO PASSING MBHO POLICE STATIO | KODWENI BRIDGE, DROPPING AND PICKING OF F | PASSENGERS GOIN | O M35, PROCEED TOWARDS MALUKAZI TOWNSHIP. AFTER IG TO FOLWENI, PASSING EMATSHENI AMHLOPHE, NSIMBINI, VENI POLICE STATION, TURN LEFT NDABEZITHA ROAD, INTO |
| 12.2 | 2206PT2202JB00 | 0051019 - 2. FOLWENI TO JACOBS. | | |
| | FROM FOLWENI TAXI RANK ON NDABEZITHA ROAD, PROCEED ALONG NDABEZITHA ROAD, TURN RIGHT M35, TURN LEFT TO OLD MAIN ROAD, INTO JEFFELS ROAD, INTO WILCOX ROAD, PASS TRADE CENTRE, TURN RIGHT TO PROSPECTON ROAD, TURN LEFT INTO N2, PASS DURBAN INTERNATIONAL AIRPORT, LEFT INTO INKOSI ALBERT LUTHULI HIGHWAY, TURN OFF MEREWENT, RIGHT DURANTA ROAD, TURN LEFT LANSDOWNE ROAD, RIGHT LERWICK ROAD, LEFT CHAMBERLAIN ROAD, LEFT BLUFF ROAD, TURN RIGHT BLAFOUR ROAD, PROCEED STRAIGHT THEN TURN LEFT INTO TEAKWOOD ROAD, INTO JACOBS ROAD, TURN AROUND AT THE M4 INTERCHANGE, BACK ALONG BALFOUR ROAD, RIGHT INTO QUALITY STREET, LEFT M4 / INKOSI ALBERT LUTHULI HIGHWAY, LEFT N2, RIGHT PROSPECTON ROAD, LEFT OLD MAIN ROAD, RIGHT TO JADWAT STREET, INTO ISIPINGO TAXI RANK. | | | |
| 12.3 | 2206PT2206MF0 | 0051020 - 3. FOLWENI TO PROSPECTON. | | |
| | ROAD, TURN RIG | | FOYOTA COMPANY | D, TURN RIGHT M35, PROCEED ALONG M35, LEFT INTO OLD MAIN , TURN LEFT TO THE AVENUE EAST, TURN RIGHT PROSPECTON ISIPINGO. |

| | transport Department: | | GAZETTE | |
|------|--|---|---|--|
| 4 | Transport Province of KwaZulu-Natal | | REGION: ALL | |
| 1) | Application Number: APP0162368 | 2) | Gazette Number: LGKZNG46-2024-FEB | |
| 3) | Applicant: N DLAMINI ID NO. 5410075602082 Association: ESIKHAWINI TAXI ASSOCIATION | 4) | Applicant Address: P O BOX 1046 ESIKHAWINI 3887 | |
| 5) | Existing Licence Holder: NOT APPLICABLE ID NO. NOT APPLICABLE | 6) | Existing Licence Holder Address: NOT APPLICABLE | |
| 7) | Type of application: NEW OPERATING LICENCE | 8) | Operating Licence Number: NOTAVAILABLE | |
| 9) | Vehicle Type: MINIBUS | 10) | 1 X 15 (SEATED) + 0 (STANDING) | |
| 11) | Region: KING CETSHWAYO | | | |
| 12.1 | 2207YW2207W300050647 - ESIKHAWINI TO RICHARDSBAY | | | |
| | | 34 (JOHN ROSS PA | MDLEBE MPUMA (EAST), INTO MELONI (P106). CARRY STRAIGHT RKWAY), TURN LEFT WEST CENTRAL ARTERIAL CARRY STRAIGHT /, RETURN ALONG THE SAME ROUTE. | |
| 12.2 | 2207YW2207W300050648 - ESIKHAWINI TO RICHARDS BAY VIA AL | TON | | |
| | THE B10 (P106), PAST MADLANKALA, TURN RIGHT INTO R34 (JOH THE ROAD, OFF LOADING AT BUS STOP (MARINGIN), RETURN. STRAIGHT ACROSS ALUMINA ALLEE, OFF LOADING AT DOLLAR DRIVE, TURN RIGHT AND LEFT INTO BULLION BOULEVAI ROUTE. | IN ROSS PARKWAY AMALGAMATED, E RD AND TURN LEF | | |
| 12.3 | 2207YW2207W300050655 - ESIKHAWINI (MPEMBENI) TO RICHARD | IS BAY | | |
| | DEPART ESIKHAWINI TAXI RANK, TURN RIGHT INTO MTHOMBONI ROAD, CARRY STRAIGHT ACROSS MDLEBE MPUMA ROBOTS ALONG D887 TO MPEMBENI (LEXON TEA ROOM), TURN BACK ALONG D887, STRAIGHT DOWN THE B10 (P106), PAST MADLANKALA, TURN RIGHT INTO R34 (JOHN ROSS PARKWAY), TURN LEFT INTO WEST CENTRAL ARTERIAL, CARRY STRAIGHT TO BULLION BOULEVARD, THEN LEFT INTO TAXI CITY RANK RICHARDSBAY, ALONG THE SAME ROUTE. | | | |
| 12.4 | 2207YW2207XJ00050650 - ESIKHAWINI TO EMPANGENI RAIL | | | |
| | DEPART ESIKHAWINI RANK, TURN LEFT INTO MTHOMBONI ROAD, CARRY STRAIGHT INTO D1567, TURN RIGHT INTO N2 (FREEWAY), TURN LEFT INTO R34 (JOHN ROSS PARKWAY), STRAIGHT INTO TANNER ROAD, OFF LOADING AT KENTUCKY, POST OFFICE, EMRICMOTORS AND TURN LEFT INTO B RANK, OFF LOADING THEN TURN INTO MAIN ROAD, TURN LEFT AND RIGHT GRANTHAM HIGHWAY, BACK INTO R34, TURN RIGHT INTO MAXWELL STREET, THEN LEFT INTO LOT 63 TAXI RANK, TURN RIGHT INTO N2 (NGOYA X ROADS) STRAIGHT TO EMPANGNI CIRCLE, LEFT INTO TANNER ROAD, THEN RIGHT INTO B-RANK, TURN RIGHT INTO TANNER ROAD, TURN LEFT INTO MAXWELL STREET, LEFT INTO LOT 63, TAXI RANK EMPANGENI AND RETURN ALONG THE SAME ROUTE. | | | |
| 12.5 | 2207YW2207XJ00050654 - ESIKHAWINI TO EMPANGENI LOT 63 | | | |
| | DEPART ESIKHAWINI RANK, TURN LEFT INTO MTHOMBONI ROAD PARKWAY), STRAIGHT INTO MAIN ROAD, OFF LOADING AT SPEEI TOTAL GARAGE, TURN RIGHT INTO MAXWELL STREET, THEN LEI | DY, TURN LEFT IN | TO PRESIDENT SWART AVENUE, OFF LOADING AT CENTRAL PARK, | |
| 12.6 | 2207YW2207XJ00050657 - ESIKHAWINI (PORT DUNFORD) TO EMP | ANGENI | | |
| | DEPART ESIKHAWINI RANK TO PORT DUNFORD, ALONG D537 TO KWAMOLI TEA ROOM AND TURN BACK ALONG D537, TURN LEFT INTO D1597, STRAIGHT TO MASONGO X ROADS, TURN LEFT INTO MDLEBE MPUMA, RIGHT INTO MELONI (P106), CARRY STRAIGHT DOWNTHE B10 (P106), PAST MADLANKAL, TURN LEFT INTO R34 (JOHN ROSS PARKWAY), TURN LEFT INTO TANNER ROAD, OFFLOADING AT KENTUCKY, POST OFFICE, EMRIC MOTORS, LEFT INTO B-RANK, BACK INTO MAIN ROAD, LEFT AND RIGHT INTO GRANTAM HIGHWAY, TURN RIGHT INTO MAXWELL STREET, THEN LEFT INTO LOT 63 TAXI RANK EMPANGNI, AND RETURN ALONG THE SAME ROUTE. | | | |
| 12.7 | 2207YW220B8L00179114 - ESIKHAWINI TO KWADLANGEZWA. | | | |
| | ROAD R102 TO ESIKHAWINI TAXI RANK SITUATED AT MTHOMBEN | RE AFTER TURNING TAXI RANK AND RE CE, MFUNDO STRE NI ROAD DROP OFF | 3 RIGHT TO UNGOYE UNIVERSITY,KWADLANGEZWA TAXI RANK TURN ALONG THE SAME ROUTE IN RESPECT OF ETA AND THE ET,PICK UP AND DROP OFF PASSENGERS, STRAIGHT TO CROSS | |

| | transport Department: Transport Province of KwaZulu-Natal | | GAZETTE LGKZNG46-2024-FEB REGION: ALL |
|-----------|---|--|--|
| 1) | Application Number: APP0165977 | 2) | Gazette Number: LGKZNG46-2024-FEB |
| 3) | Applicant: TD PHAKATHI ID NO. 5703010417081 Association: ZAMOKUHLE TAXI ASSOCIATION (PAULPIETERS) | 4) | Applicant Address: P.O BOX 731 PAULPIETERSBURG |
| 5) | Existing Licence Holder: NOT APPLICABLE ID NO. NOT APPLICABLE | 6) | 3180 Existing Licence Holder Address: NOT APPLICABLE |
| 7) | Type of application: ADD AUTHORISATIONS/ROUTES | 8) | Operating Licence Number: LGKZN0303000677 |
| 9) 11) | Vehicle Type: MINIBUS Region: UTHUKELA | 10) | 1 X 15 (SEATED) + 0 (STANDING) |
| 12.1 | 2207J821004R10179031 - PAULPIETERSBURG TO DURBAN - ALTERNATIVE FROM TAXI RANK TURN RIGHT TO KRUGER STREET TURN LEFT TO JOUE JOIN R33, PROCEED AND PASS VRYHEID TURN LEFT TO R69 AND TURN F PASS ESHOWE,GINGINDLOVU AND TURN RIGHT TO DOKODWENI TOLL PI BALLITO AND TURN LEFT AND TURN RIGHT TO JOIN M4 RUTH FIRST HIGH UMNGENI ROAD R102 STRAIGHT TO DURBAN STATION TO DROP AND PIG STANFORD HILL STREET AND TURN RIGHT TO JOIN ARGYLE ROAD UNTIL | BERT STRE RIGHT R34 LAZA TO JO HWAY TO E CK RETURI | AND PROCEED TO PASS MELMOTH STRAIGHT UNTIL ROAD R66 DIN N2 STRAIGHT TO MVOTI TOLL PLAZA TILL OFF RAMP TO DURBAN THEN TURN RIGHT TO ARGYLE ROAD THEN TURN LEFT N FROM ASBORNE STREET TURN RIGHT TO FIRST AVENUE TILL |

| | transport Department: Transport Province of KwaZulu-Natal | | GAZETTE LGKZNG46-2024-FEB REGION: ALL |
|-----------|---|--|--|
| 1) | Application Number: APP0165971 | 2) | Gazette Number: LGKZNG46-2024-FEB |
| 3) | Applicant: TB MTETWA ID NO. 8904205547081 Association: ZAMOKUHLE TAXI ASSOCIATION (PAULPIETERS) | 4) | Applicant Address: P.O BOX 2292 PAULPIETERSBURG 3180 |
| 5) | Existing Licence Holder: NOT APPLICABLE ID NO. NOT APPLICABLE | 6) | Existing Licence Holder Address: NOT APPLICABLE |
| 7) | Type of application: ADD AUTHORISATIONS/ROUTES | 8) | Operating Licence Number: LGKZN0303000600 |
| 9) 11) | Vehicle Type: MINIBUS Region: UTHUKELA | 10) | 1 X 15 (SEATED) + 0 (STANDING) |
| 12.1 | 2207J821004R10179031 - PAULPIETERSBURG TO DURBAN - ALTERNAT | TIVE. | |
| | FROM TAXI RANK TURN RIGHT TO KRUGER STREET TURN LEFT TO JO JOIN R33, PROCEED AND PASS VRYHEID TURN LEFT TO R69 AND TUF PASS ESHOWE,GINGINDLOVU AND TURN RIGHT TO DOKODWENI TOL BALLITO AND TURN LEFT AND TURN RIGHT TO JOIN M4 RUTH FIRST H UMNGENI ROAD R102 STRAIGHT TO DURBAN STATION TO DROP AND STANFORD HILL STREET AND TURN RIGHT TO JOIN ARGYLE ROAD U | N RIGHT R34 L PLAZA TO JO IIGHWAY TO D PICK RETUR | AND PROCEED TO PASS MELMOTH STRAIGHT UNTIL ROAD R66 DIN N2 STRAIGHT TO MVOTI TOLL PLAZA TILL OFF RAMP TO DURBAN THEN TURN RIGHT TO ARGYLE ROAD THEN TURN LEFT N FROM ASBORNE STREET TURN RIGHT TO FIRST AVENUE TILL |

| | transport Department: Transport Province of KwaZulu-Natal | | GAZETTE LGKZNG46-2024-FEB REGION: ALL | | |
|------|---|-----|---|--|--|
| 1) | Application Number: APP0166032 | 2) | Gazette Number: LGKZNG46-2024-FEB | | |
| 3) | Applicant: SA MBOKAZI ID NO. 3903045241082 Association: ZAMOKUHLE TAXI ASSOCIATION (PAULPIETERS) | 4) | Applicant Address: PO BOX 312 PAULPIETERSBURG 3180 | | |
| 5) | Existing Licence Holder: NOT APPLICABLE ID NO. NOT APPLICABLE | 6) | Existing Licence Holder Address: NOT APPLICABLE | | |
| 7) | Type of application: ADD AUTHORISATIONS/ROUTES | 8) | Operating Licence Number: LGKZN1003000087 | | |
| 9) | Vehicle Type: MINIBUS | 10) | 1 X 14 (SEATED) + 0 (STANDING) | | |
| 11) | Region: UTHUKELA | | | | |
| 12.1 | 2207J821004R10179031 - PAULPIETERSBURG TO DURBAN - ALTERNATIVE. FROM TAXI RANK TURN RIGHT TO KRUGER STREET TURN LEFT TO JOUBERT STREET, TURN LEFT TO MARK STREET, TURN LEFT TO HIGH STREET TO JOIN R33, PROCEED AND PASS VRYHEID TURN LEFT TO R69 AND TURN RIGHT R34 AND PROCEED TO PASS MELMOTH STRAIGHT UNTIL ROAD R66 PASS ESHOWE,GINGINDLOVU AND TURN RIGHT TO DOKODWENI TOLL PLAZA TO JOIN N2 STRAIGHT TO MVOTI TOLL PLAZA TILL OFF RAMP TO BALLITO AND TURN LEFT AND TURN RIGHT TO JOIN MA RUTH FIRST HIGHWAY TO DURBAN THEN TURN RIGHT TO ARGYLE ROAD THEN TURN LEFT UMNGENI ROAD R102 STRAIGHT TO DURBAN STATION TO DROP AND PICK RETURN FROM ASBORNE STREET TURN RIGHT TO FIRST AVENUE TILL STANFORD HILL STREET AND TURN RIGHT TO JOIN ARGYLE ROAD UNTIL PAULPIETERSBURG. | | | | |

| 2 | Eransport Department: Transport Province of KwaZulu-Natal | | GAZETTE LGKZNG46-2024-FEB REGION: ALL | | |
|------|--|--|--|--|--|
| 1) | Application Number: APP0166029 | 2) | Gazette Number: LGKZNG46-2024-FEB | | |
| 3) | Applicant: SA MBOKAZI ID NO. 3903045241082 Association: ZAMOKUHLE TAXI ASSOCIATION (PAULPIETERS) | 4) | Applicant Address: PO BOX 312 PAULPIETERSBURG 3180 | | |
| 5) | Existing Licence Holder: NOT APPLICABLE ID NO. NOT APPLICABLE | 6) | Existing Licence Holder Address: NOT APPLICABLE | | |
| 7) | Type of application: ADD AUTHORISATIONS/ROUTES | 8) | Operating Licence Number: LGKZN0303000644 | | |
| 9) | Vehicle Type: MINIBUS | 10) | 1 X 15 (SEATED) + 0 (STANDING) | | |
| 11) | Region: UTHUKELA | | | | |
| 12.1 | 2207J821004R10179031 - PAULPIETERSBURG TO DURBAN - ALTERNATIVE. | | | | |
| | FROM TAXI RANK TURN RIGHT TO KRUGER STREET TURN LEFT TO JOUE JOIN R33, PROCEED AND PASS VRYHEID TURN LEFT TO R69 AND TURN I PASS ESHOWE,GINGINDLOVU AND TURN RIGHT TO DOKODWENI TOLL P BALLITO AND TURN LEFT AND TURN RIGHT TO JOIN M4 RUTH FIRST HIGI UMNGENI ROAD R102 STRAIGHT TO DURBAN STATION TO DROP AND PI STANFORD HILL STREET AND TURN RIGHT TO JOIN ARGYLE ROAD UNTI | RIGHT R34 LAZA TO JO HWAY TO E CK RETUR | AND PROCEED TO PASS MELMOTH STRAIGHT UNTIL ROAD R66 DIN N2 STRAIGHT TO MVOTI TOLL PLAZA TILL OFF RAMP TO DURBAN THEN TURN RIGHT TO ARGYLE ROAD THEN TURN LEFT N FROM ASBORNE STREET TURN RIGHT TO FIRST AVENUE TILL | | |

| | transport Department: Transport Province of KwaZulu-Natal | | GAZETTE LGKZNG46-2024-FEB REGION: ALL | | |
|------|---|---|--|--|--|
| 1) | Application Number: APP0166033 | 2) | Gazette Number: LGKZNG46-2024-FEB | | |
| 3) | Applicant: Z NKWANYANA ID NO. 6706185254089 Association: ZAMOKUHLE TAXI ASSOCIATION (PAULPIETERS) | 4) | Applicant Address: P.O. BOX 433 PAULPIETTERSBURG KWAZULU- NATAL 3180 | | |
| 5) | Existing Licence Holder: NOT APPLICABLE ID NO. NOT APPLICABLE | 6) | Existing Licence Holder Address: NOT APPLICABLE | | |
| 7) | Type of application: ADD AUTHORISATIONS/ROUTES | 8) | Operating Licence Number: LGKZN0303000404 | | |
| 9) | Vehicle Type: MINIBUS | 10) | 1 X 15 (SEATED) + 0 (STANDING) | | |
| 11) | Region: UTHUKELA | | | | |
| 12.1 | 2207J821004R10179031 - PAULPIETERSBURG TO DURBAN - ALTERNATIVE. | | | | |
| | FROM TAXI RANK TURN RIGHT TO KRUGER STREET TURN LEFT TO JOUBE JOIN R33, PROCEED AND PASS VRYHEID TURN LEFT TO R69 AND TURN RI PASS ESHOWE,GINGINDLOVU AND TURN RIGHT TO DOKODWENI TOLL PL BALLITO AND TURN LEFT AND TURN RIGHT TO JOIN MA RUTH FIRST HIGH UMNGENI ROAD R102 STRAIGHT TO DURBAN STATION TO DROP AND PIC STANFORD HILL STREET AND TURN RIGHT TO JOIN ARGYLE ROAD UNTIL | IGHT R34 AZA TO J WAY TO I K RETUR | AND PROCEED TO PASS MELMOTH STRAIGHT UNTIL ROAD R66 DIN N2 STRAIGHT TO MVOTI TOLL PLAZA TILL OFF RAMP TO DURBAN THEN TURN RIGHT TO ARGYLE ROAD THEN TURN LEFT N FROM ASBORNE STREET TURN RIGHT TO FIRST AVENUE TILL | | |

| | | transport Department: Transport Province of KwaZulu-Natal | | GAZETTE LGKZNG46-2024-FEB REGION: ALL | |
|------|--|---|---|--|--|
| 1) | Application Nur | nber: APP0166035 | 2) | Gazette Number: LGKZNG46-2024-FEB | |
| 3) | Applicant: SA X ID NO. 7511295 Association: ZA | | 4) | Applicant Address: P O BOX 580 PAULPIETERSBURG | |
| | | | | 3180 | |
| 5) | Existing Licenc ID NO. NOT APP | e Holder: NOT APPLICABLE PLICABLE | 6) | Existing Licence Holder Address: NOT APPLICABLE | |
| 7) | Type of application | tion: ADD AUTHORISATIONS/ROUTES | 8) | Operating Licence Number: LGKZN0303000329 | |
| 9) | Vehicle Type: M | INIBUS | 10) | 1 X 15 (SEATED) + 0 (STANDING) | |
| 11) | Region: UTHUK | ELA | | | |
| 12.1 | 2207J821004R10179031 - PAULPIETERSBURG TO DURBAN - ALTERNATIVE. | | | | |
| | JOIN R33, PROC PASS ESHOWE, BALLITO AND TI UMNGENI ROAI | EED AND PASS VRYHEID TURN LEFT TO R69 AND TURN GINGINDLOVU AND TURN RIGHT TO DOKODWENI TOLL P JRN LEFT AND TURN RIGHT TO JOIN M4 RUTH FIRST HIG | RIGHT R34 LAZA TO J HWAY TO I CK RETUR | ET, TURN LEFT TO MARK STREET, TURN LEFT TO HIGH STREET TO AND PROCEED TO PASS MELMOTH STRAIGHT UNTIL ROAD R66 DIN N2 STRAIGHT TO MVOTI TOLL PLAZA TILL OFF RAMP TO DURBAN THEN TURN RIGHT TO ARGYLE ROAD THEN TURN LEFT N FROM ASBORNE STREET TURN RIGHT TO FIRST AVENUE TILL TERSBURG. | |

| | transport Department: Transport Province of KwaZulu-Natal | | GAZETTE LGKZNG46-2024-FEB REGION: ALL |
|------|--|--|--|
| 1) | Application Number: APP0166036 | 2) | Gazette Number: LGKZNG46-2024-FEB |
| 3) | Applicant: SN MALINGA ID NO. 4801045620082 Association: ZAMOKUHLE TAXI ASSOCIATION (PAULPIETERS) | 4) | Applicant Address: P O BOX 85 PAULPIETERSBURG 3180 |
| 5) | Existing Licence Holder: NOT APPLICABLE ID NO. NOT APPLICABLE | 6) | Existing Licence Holder Address: NOT APPLICABLE |
| 7) | Type of application: ADD AUTHORISATIONS/ROUTES | 8) | Operating Licence Number: LGKZN0303001703 |
| 9) | Vehicle Type: MINIBUS | 10) | 1 X 13 (SEATED) + 0 (STANDING) |
| 11) | Region: UTHUKELA | | |
| 12.1 | 2207J821004R10179031 - PAULPIETERSBURG TO DURBAN - ALTERNATIVE FROM TAXI RANK TURN RIGHT TO KRUGER STREET TURN LEFT TO JOUE JOIN R33, PROCEED AND PASS VRYHEID TURN LEFT TO R69 AND TURN F PASS ESHOWE, GINGINDLOVU AND TURN RIGHT TO JOIN MA RUTH FIRST HIG BALLITO AND TURN LEFT AND TURN RIGHT TO JOIN MA RUTH FIRST HIG UMNGENI ROAD R102 STRAIGHT TO DURBAN STATION TO DROP AND PIN STANFORD HILL STREET AND TURN RIGHT TO JOIN ARGYLE ROAD UNTIL | BERT STRE RIGHT R34 LAZA TO JO HWAY TO E CK RETURI | AND PROCEED TO PASS MELMOTH STRAIGHT UNTIL ROAD R66 DIN Nº STRAIGHT TO MVOTI TOLL PLAZA TILL OFF RAMP TO DURBAN THEN TURN RIGHT TO ARGYLE ROAD THEN TURN LEFT V FROM ASBORNE STREET TURN RIGHT TO FIRST AVENUE TILL |

| | Eransport Department: Transport Province of KwaZulu-Natal | | GAZETTE LGKZNG46-2024-FEB REGION: ALL | | |
|------|--|---|--|--|--|
| 1) | Application Number: APP0166172 | 2) | Gazette Number: LGKZNG46-2024-FEB | | |
| 3) | Applicant: BD MNDEBELE ID NO. 5511155270086 Association: ZAMOKUHLE TAXI ASSOCIATION (PAULPIETERS) | 4) | Applicant Address: P O BOX 856 PAULPIETERSBURG 3180 | | |
| 5) | Existing Licence Holder: NOT APPLICABLE ID NO. NOT APPLICABLE | 6) | Existing Licence Holder Address: NOT APPLICABLE | | |
| 7) | Type of application: ADD AUTHORISATIONS/ROUTES | 8) | Operating Licence Number: LGKZN0303000833 | | |
| 9) | Vehicle Type: MIDIBUS | 10) | 1 X 22 (SEATED) + 0 (STANDING) | | |
| 11) | Region: UTHUKELA | | | | |
| 12.1 | 2207J821004R10179031 - PAULPIETERSBURG TO DURBAN - ALTERNATIVE. | | | | |
| | FROM TAXI RANK TURN RIGHT TO KRUGER STREET TURN LEFT TO JOU JOIN R33, PROCEED AND PASS VRYHEID TURN LEFT TO R69 AND TURN PASS ESHOWE,GINGINDLOVU AND TURN RIGHT TO DOKODWENI TOLL F BALLITO AND TURN LEFT AND TURN RIGHT TO JOIN M4 RUTH FIRST HIG UMNGENI ROAD R102 STRAIGHT TO DURBAN STATION TO DROP AND PI STANFORD HILL STREET AND TURN RIGHT TO JOIN ARGYLE ROAD UNTI | RIGHT R34 PLAZA TO JO HWAY TO E ICK RETURI | AND PROCEED TO PASS MELMOTH STRAIGHT UNTIL ROAD R66 DIN N2 STRAIGHT TO MVOTI TOLL PLAZA TILL OFF RAMP TO DURBAN THEN TURN RIGHT TO ARGYLE ROAD THEN TURN LEFT N FROM ASBORNE STREET TURN RIGHT TO FIRST AVENUE TILL | | |

| | Eransport Department: Transport Province of KwaZulu-Natal | | GAZETTE LGKZNG46-2024-FEB REGION: ALL |
|------|--|---|--|
| 1) | Application Number: APP0166173 | 2) | Gazette Number: LGKZNG46-2024-FEB |
| 3) | Applicant: BD MNDEBELE ID NO. 5511155270086 Association: ZAMOKUHLE TAXI ASSOCIATION (PAULPIETERS) | 4) | Applicant Address: P O BOX 856 PAULPIETERSBURG 3180 |
| 5) | Existing Licence Holder: NOT APPLICABLE ID NO. NOT APPLICABLE | 6) | Existing Licence Holder Address: NOT APPLICABLE |
| 7) | Type of application: ADD AUTHORISATIONS/ROUTES | 8) | Operating Licence Number: LGKZN0303001778 |
| 9) | Vehicle Type: MINIBUS | 10) | 1 X 15 (SEATED) + 0 (STANDING) |
| 11) | Region: UTHUKELA | | |
| 12.1 | 2207J821004R10179031 - PAULPIETERSBURG TO DURBAN - ALTERNATIV FROM TAXI RANK TURN RIGHT TO KRUGER STREET TURN LEFT TO JOU JOIN R33, PROCEED AND PASS VRYHEID TURN LEFT TO R69 AND TURN PASS ESHOWE, GINGINDLOVU AND TURN RIGHT TO JOIN WA RUTH FIRST HIG BALLITO AND TURN LEFT AND TURN RIGHT TO JOIN WA RUTH FIRST HIG UMNGENI ROAD R102 STRAIGHT TO DURBAN STATION TO DROP AND PI STANFORD HILL STREET AND TURN RIGHT TO JOIN ARGYLE ROAD UNTI | BERT STRE RIGHT R34 PLAZA TO JO HWAY TO E ICK RETUR | AND PROCEED TO PASS MELMOTH STRAIGHT UNTIL ROAD R66 DIN N2 STRAIGHT TO MVOTI TOLL PLAZA TILL OFF RAMP TO DURBAN THEN TURN RIGHT TO ARGYLE ROAD THEN TURN LEFT N FROM ASBORNE STREET TURN RIGHT TO FIRST AVENUE TILL |

| | | transport Department: Transport Province of KwaZulu-Natal | | GAZETTE LGKZNG46-2024-FEB REGION: ALL | | |
|------|--|---|---|--|--|--|
| 1) | Application Nur | nber: APP0166038 | 2) | Gazette Number: LGKZNG46-2024-FEB | | |
| 3) | Applicant: SN M ID NO. 48010450 Association: ZA | | 4) | Applicant Address: P O BOX 85 PAULPIETERSBURG 3180 | | |
| 5) | Existing Licenc ID NO. NOT APP | e Holder: NOT APPLICABLE PLICABLE | 6) | Existing Licence Holder Address: NOT APPLICABLE | | |
| 7) | Type of application | tion: ADD AUTHORISATIONS/ROUTES | 8) | Operating Licence Number: LGKZN0303001702 | | |
| 9) | Vehicle Type: N | INIBUS | 10) | 1 X 15 (SEATED) + 0 (STANDING) | | |
| 11) | Region: UTHUK | ELA | | | | |
| 12.1 | 2207J821004R10 | 2207J821004R10179031 - PAULPIETERSBURG TO DURBAN - ALTERNATIVE. | | | | |
| | JOIN R33, PROC PASS ESHOWE, BALLITO AND TI UMNGENI ROAI | EED AND PASS VRYHEID TURN LEFT TO R69 AND TUR GINGINDLOVU AND TURN RIGHT TO DOKODWENI TOL JRN LEFT AND TURN RIGHT TO JOIN M4 RUTH FIRST H | N RIGHT R34 L PLAZA TO JO IIGHWAY TO D PICK RETURI | ET, TURN LEFT TO MARK STREET, TURN LEFT TO HIGH STREET TO AND PROCEED TO PASS MELMOTH STRAIGHT UNTIL ROAD R66 DIN N2 STRAIGHT TO MVOTI TOLL PLAZA TILL OFF RAMP TO JURBAN THEN TURN RIGHT TO ARGYLE ROAD THEN TURN LEFT N FROM ASBORNE STREET TURN RIGHT TO FIRST AVENUE TILL TERSBURG. | | |

| | transport Department: Transport Province of KwaZulu-Natal | | GAZETTE LGKZNG46-2024-FEB REGION: ALL |
|------|---|---|--|
| 1) | Application Number: APP0166141 | 2) | Gazette Number: LGKZNG46-2024-FEB |
| 3) | Applicant: LE NENE ID NO. 5808210381084 Association: ZAMOKUHLE TAXI ASSOCIATION (PAULPIETERS) | 4) | Applicant Address: PO BOX 339 PAULPIETERSBURG 3180 |
| 5) | Existing Licence Holder: NOT APPLICABLE ID NO. NOT APPLICABLE | 6) | Existing Licence Holder Address: NOT APPLICABLE |
| 7) | Type of application: ADD AUTHORISATIONS/ROUTES | 8) | Operating Licence Number: LGKZN0303001728 |
| 9) | Vehicle Type: MINIBUS | 10) | 1 X 13 (SEATED) + 0 (STANDING) |
| 11) | Region: UTHUKELA | | |
| 12.1 | 2207J821004R10179031 - PAULPIETERSBURG TO DURBAN - ALTERNATIV | E. | |
| | FROM TAXI RANK TURN RIGHT TO KRUGER STREET TURN LEFT TO JOUI JOIN R33, PROCEED AND PASS VRYHEID TURN LEFT TO R69 AND TURN PASS ESHOWE,GINGINDLOVU AND TURN RIGHT TO DOKODWENI TOLL P BALLITO AND TURN LEFT AND TURN RIGHT TO JOIN M4 RUTH FIRST HIG UMNGENI ROAD R102 STRAIGHT TO DURBAN STATION TO DROP AND PI STANFORD HILL STREET AND TURN RIGHT TO JOIN ARGYLE ROAD UNTI | RIGHT R34 PLAZA TO JO HWAY TO E ICK RETURI | AND PROCEED TO PASS MELMOTH STRAIGHT UNTIL ROAD R66 DIN N2 STRAIGHT TO MVOTI TOLL PLAZA TILL OFF RAMP TO DURBAN THEN TURN RIGHT TO ARGYLE ROAD THEN TURN LEFT N FROM ASBORNE STREET TURN RIGHT TO FIRST AVENUE TILL |

| | | transport Department: Transport Province of KwaZulu-Natal | | GAZETTE LGKZNG46-2024-FEB REGION: ALL | |
|------|--|--|---|--|--|
| 1) | Application Nur | nber: APP0166174 | 2) | Gazette Number: LGKZNG46-2024-FEB | |
| 3) | Applicant: BR G ID NO. 53051554 Association: ZA | | 4) | Applicant Address: P O BOX 248 PAULPIETERSBURG | |
| | | | | 3180 | |
| 5) | Existing Licence ID NO. NOT APP | e Holder: NOT APPLICABLE PLICABLE | 6) | Existing Licence Holder Address: NOT APPLICABLE | |
| 7) | Type of applicat | ion: ADD AUTHORISATIONS/ROUTES | 8) | Operating Licence Number: LGKZN0303000662 | |
| 9) | Vehicle Type: M | INIBUS | 10) | 1 X 15 (SEATED) + 0 (STANDING) | |
| 11) | Region: UTHUK | ELA | | | |
| 12.1 | 2207J821004R10179031 - PAULPIETERSBURG TO DURBAN - ALTERNATIVE. | | | | |
| | JOIN R33, PROC PASS ESHOWE, BALLITO AND TU UMNGENI ROAI | EED AND PASS VRYHEID TURN LEFT TO R69 AND TURN I GINGINDLOVU AND TURN RIGHT TO DOKODWENI TOLL P JRN LEFT AND TURN RIGHT TO JOIN M4 RUTH FIRST HIGI | RIGHT R34 LAZA TO J HWAY TO I CK RETUR | ET, TURN LEFT TO MARK STREET, TURN LEFT TO HIGH STREET TO AND PROCEED TO PASS MELMOTH STRAIGHT UNTIL ROAD R66 DIN N2 STRAIGHT TO MVOTI TOLL PLAZA TILL OFF RAMP TO DURBAN THEN TURN RIGHT TO ARGYLE ROAD THEN TURN LEFT N FROM ASBORNE STREET TURN RIGHT TO FIRST AVENUE TILL TERSBURG. | |

| | transport Department: Transport Province of KwaZulu-Natal | | GAZETTE LGKZNG46-2024-FEB REGION: ALL |
|------|---|--|--|
| 1) | Application Number: APP0166175 | 2) | Gazette Number: LGKZNG46-2024-FEB |
| 3) | Applicant: BD MNDEBELE ID NO. 5511155270086 Association: ZAMOKUHLE TAXI ASSOCIATION (PAULPIETERS) | 4) | Applicant Address: P O BOX 856 PAULPIETERSBURG 3180 |
| 5) | Existing Licence Holder: NOT APPLICABLE ID NO. NOT APPLICABLE | 6) | Existing Licence Holder Address: NOT APPLICABLE |
| 7) | Type of application: ADD AUTHORISATIONS/ROUTES | 8) | Operating Licence Number: LGKZN0303000832 |
| 9) | Vehicle Type: MINIBUS | 10) | 1 X 14 (SEATED) + 0 (STANDING) |
| 11) | Region: UTHUKELA | | |
| 12.1 | 2207J821004R10179031 - PAULPIETERSBURG TO DURBAN - ALTERNATIV FROM TAXI RANK TURN RIGHT TO KRUGER STREET TURN LEFT TO JOU JOIN R33, PROCEED AND PASS VRYHEID TURN LEFT TO R69 AND TURN PASS ESHOWE,GINGINDLOVU AND TURN RIGHT TO DOKODWENI TOLL F BALLITO AND TURN LEFT AND TURN RIGHT TO JOIN MA RUTH FIRST HIG UMNGENI ROAD R102 STRAIGHT TO DURBAN STATION TO DROP AND P STANFORD HILL STREET AND TURN RIGHT TO JOIN ARGYLE ROAD UNT | BERT STRE RIGHT R34 PLAZA TO JO HWAY TO E ICK RETURI | AND PROCEED TO PASS MELMOTH STRAIGHT UNTIL ROAD R66 DIN N2 STRAIGHT TO MVOTI TOLL PLAZA TILL OFF RAMP TO DURBAN THEN TURN RIGHT TO ARGYLE ROAD THEN TURN LEFT N FROM ASBORNE STREET TURN RIGHT TO FIRST AVENUE TILL |

| | transport Department: Transport Province of KwaZulu-Natal | | GAZETTE LGKZNG46-2024-FEB REGION: ALL | | | |
|-----------|--|---|---|--|--|--|
| 1) | Application Number: APP0166177 | 2) | Gazette Number: LGKZNG46-2024-FEB | | | |
| 3) | Applicant: TPS NDLOVU ID NO. 7701056670082 Association: ZAMOKUHLE TAXI ASSOCIATION (PAULPIETERS) | 4) | Applicant Address: P.O.BOX 278 PAULPIETERSBURG 3180 | | | |
| 5) | Existing Licence Holder: NOT APPLICABLE ID NO. NOT APPLICABLE | 6) | Existing Licence Holder Address: NOT APPLICABLE | | | |
| 7) | Type of application: ADD AUTHORISATIONS/ROUTES | 8) | Operating Licence Number: LGKZN0303001317 | | | |
| 9) 11) | Vehicle Type: MINIBUS Region: UTHUKELA | 10) | 1 X 15 (SEATED) + 0 (STANDING) | | | |
| 12.1 | 2207J821004R10179031 - PAULPIETERSBURG TO DURBAN - ALTERNA | 2207J821004R10179031 - PAULPIETERSBURG TO DURBAN - ALTERNATIVE. | | | | |
| | FROM TAXI RANK TURN RIGHT TO KRUGER STREET TURN LEFT TO JU JOIN R33, PROCEED AND PASS VRYHEID TURN LEFT TO R69 AND TU PASS ESHOWE,GINGINDLOVU AND TURN RIGHT TO DOKODWENI TOL BALLITO AND TURN LEFT AND TURN RIGHT TO JOIN M4 RUTH FIRST I UMNGENI ROAD R102 STRAIGHT TO DURBAN STATION TO DROP AND STANFORD HILL STREET AND TURN RIGHT TO JOIN ARGYLE ROAD U | RN RIGHT R34 LL PLAZA TO J0 HIGHWAY TO E D PICK RETURI | AND PROCEED TO PASS MELMOTH STRAIGHT UNTIL ROAD R66 DIN Nº STRAIGHT TO MVOTI TOLL PLAZA TILL OFF RAMP TO DURBAN THEN TURN RIGHT TO ARGYLE ROAD THEN TURN LEFT IN FROM ASBORNE STREET TURN RIGHT TO FIRST AVENUE TILL | | | |

| 2 | | transport Department: Transport Province of KwaZulu-Natal | | GAZETTE LGKZNG46-2024-FEB REGION: ALL |
|------|--|---|--|--|
| 1) | Application Nun | nber: APP0166258 | 2) | Gazette Number: LGKZNG46-2024-FEB |
| 3) | Applicant: ME M ID NO. 60022853 Association: ZA | | 4) | Applicant Address: P.O BOX 85 PAULPIETERSBURG 3180 3180 |
| 5) | Existing Licence ID NO. NOT APP | e Holder: NOT APPLICABLE °LICABLE | 6) | Existing Licence Holder Address: NOT APPLICABLE |
| 7) | Type of applicat | ion: ADD AUTHORISATIONS/ROUTES | 8) | Operating Licence Number: LGKZN0303000898 |
| 9) | Vehicle Type: M | INIBUS | 10) | 1 X 15 (SEATED) + 0 (STANDING) |
| 11) | Region: UTHUK | ELA | | |
| 12.1 | 2207J821004R10179031 - PAULPIETERSBURG TO DURBAN - ALTERNATIVE. | | | |
| | JOIN R33, PROC PASS ESHOWE, BALLITO AND TU UMNGENI ROAD | EED AND PASS VRYHEID TURN LEFT TO R69 AND TURN R GINGINDLOVU AND TURN RIGHT TO DOKODWENI TOLL PL JRN LEFT AND TURN RIGHT TO JOIN M4 RUTH FIRST HIGH | IGHT R34 AZA TO JO WAY TO D K RETUR | ET, TURN LEFT TO MARK STREET, TURN LEFT TO HIGH STREET TO AND PROCEED TO PASS MELMOTH STRAIGHT UNTIL ROAD R66 DIN N2 STRAIGHT TO MVOTI TOLL PLAZA TILL OFF RAMP TO DURBAN THEN TURN RIGHT TO ARGYLE ROAD THEN TURN LEFT N FROM ASBORNE STREET TURN RIGHT TO FIRST AVENUE TILL FERSBURG. |

| | transport Department: Transport Province of KwaZulu-Natal | | GAZETTE LGKZNG46-2024-FEB REGION: ALL |
|-----------|---|--|--|
| 1) | Application Number: APP0166227 | 2) | Gazette Number: LGKZNG46-2024-FEB |
| 3) | Applicant: MP DLONGOLO ID NO. 7610045796082 Association: ZAMOKUHLE TAXI ASSOCIATION (PAULPIETERS) | 4) | Applicant Address: PO BOX 717 PAULPIETERSBURG |
| 5) | Existing Licence Holder: NOT APPLICABLE ID NO. NOT APPLICABLE | 6) | 3180 Existing Licence Holder Address: NOT APPLICABLE |
| 7) | Type of application: ADD AUTHORISATIONS/ROUTES | 8) | Operating Licence Number: LGKZN1003000063 |
| 9) 11) | Vehicle Type: MINIBUS Region: UTHUKELA | 10) | 1 X 15 (SEATED) + 0 (STANDING) |
| 12.1 | 2207J821004R10179031 - PAULPIETERSBURG TO DURBAN - ALTERNATIVE FROM TAXI RANK TURN RIGHT TO KRUGER STREET TURN LEFT TO JOUE JOIN R33, PROCEED AND PASS VRYHEID TURN LEFT TO R69 AND TURN I PASS ESHOWE, GINGINDLOVU AND TURN RIGHT TO DOKODWENI TOLL P BALLITO AND TURN LEFT AND TURN RIGHT TO JOIN M4 RUTH FIRST HIGI UMNGENI ROAD R102 STRAIGHT TO DURBAN STATION TO DROP AND PI STANFORD HILL STREET AND TURN RIGHT TO JOIN ARGYLE ROAD UNTI | BERT STRE RIGHT R34 LAZA TO J HWAY TO I CK RETUR | AND PROCEED TO PASS MELMOTH STRAIGHT UNTIL ROAD R66 OIN N2 STRAIGHT TO MVOTI TOLL PLAZA TILL OFF RAMP TO DURBAN THEN TURN RIGHT TO ARGYLE ROAD THEN TURN LEFT N FROM ASBORNE STREET TURN RIGHT TO FIRST AVENUE TILL |

| | | transport Department: Transport Province of KwaZulu-Natal | | GAZETTE LGKZNG46-2024-FEB REGION: ALL |
|------|---|---|-------------------------------|---|
| 1) | Application Nur | nber: APP0167464 | 2) | Gazette Number: LGKZNG46-2024-FEB |
| 3) | Applicant: SV M ID NO. 62041058 Association: KL | | 4) | Applicant Address: PO BOX 48 ELANDSLAAGTE |
| | | | | 2900 |
| 5) | Existing Licence ID NO. NOT APP | e Holder: NOT APPLICABLE PLICABLE | 6) | Existing Licence Holder Address: NOT APPLICABLE |
| 7) | Type of applicat | tion: ADD AUTHORISATIONS/ROUTES | 8) | Operating Licence Number: LGKZN0303001512 |
| 9) | Vehicle Type: M | INIBUS | 10) | 1 X 15 (SEATED) + 0 (STANDING) |
| 11) | Region: UTHUK | ELA | | |
| 12.1 | 2202DH2100BF0 | 0051125 - MATIWANESKOP TO LADYSMITH / ILLING RO | OAD TAXI RAN | ζ. |
| | INBOUND. | | | |
| | COLLINGS PASS WITH N11 NEWC | S ROAD TURN LEFT INTO NEWCASTLE ROAD N11, ALC CASLTLE ROAD AND TURN OFF AT MATIWANE STATIC | ong N11 Road N, Load and (| 88 ROAD, ALONG D498 ROAD INTO COLLINGSPASS ROAD, ALONG TURN OFF ELANDSLAAGTE, LOAD AND OFF LOAD AND PROCEED DFF LOAD ALONG NEWCASTLE ROAD. TURN OFF ENDAKANE LOAD MPSON ROAD AND TURN INTO ILLING ROAD TAXI RANK. |
| | ALTERNATIVE. | | | |
| | FROM ILLING RO RANK. | DAD TURN RIGHT INTO ALFRED STREET, PROCEED A | ND TURN LEFT | INTO CRAWSAW ROAD AND TURN INTO LYELL STREET TAXI |
| | OUTBOUND. | | | |
| | ILLING ROAD TA PROCEED WITH | XI RANK TURN RIGHT INTO THOMPSON ROAD AND T | URN RIGHT IN DAD AND LOAD | TURN RIGHT INTO NEWCASTLE ROAD. ALTERNATIVELY, FROM TO NEWCASTLE ROAD, OFF LOAD AND LOAD AT ENDAKANE AND ALONG NEWCASTLE ROAD AND TURN LEFT INTO COLLINGS PASS DIDNI LEFT INTO VEVIL SCHOOL MATICANESCOT TAYL RANK |

| | | transport Department: Transport Province of KwaZulu-Natal | | GAZETTE LGKZNG46-2024-FEB REGION: ALL | |
|------|--|--|---|--|--|
| 1) | Application Nur | nber: APP0166253 | 2) | Gazette Number: LGKZNG46-2024-FEB | |
| 3) | Applicant: ME N ID NO. 60022853 Association: ZA | | 4) | Applicant Address: P.O BOX 85 PAULPIETERSBURG 3180 3180 | |
| 5) | Existing Licence ID NO. NOT APP | e Holder: NOT APPLICABLE [•] LICABLE | 6) | Existing Licence Holder Address: NOT APPLICABLE | |
| 7) | Type of applicat | ion: ADD AUTHORISATIONS/ROUTES | 8) | Operating Licence Number: LGKZN0303001704 | |
| 9) | Vehicle Type: M | INIBUS | 10) | 1 X 15 (SEATED) + 0 (STANDING) | |
| 11) | Region: UTHUK | ELA | | | |
| 12.1 | 2207J821004R10179031 - PAULPIETERSBURG TO DURBAN - ALTERNATIVE. | | | | |
| | JOIN R33, PROC PASS ESHOWE, BALLITO AND TU UMNGENI ROAI | EED AND PASS VRYHEID TURN LEFT TO R69 AND TURN I GINGINDLOVU AND TURN RIGHT TO DOKODWENI TOLL P JRN LEFT AND TURN RIGHT TO JOIN M4 RUTH FIRST HIGI | RIGHT R34 LAZA TO J HWAY TO I CK RETUR | ET, TURN LEFT TO MARK STREET, TURN LEFT TO HIGH STREET TO AND PROCEED TO PASS MELMOTH STRAIGHT UNTIL ROAD R66 DIN N2 STRAIGHT TO MVOTI TOLL PLAZA TILL OFF RAMP TO DURBAN THEN TURN RIGHT TO ARGYLE ROAD THEN TURN LEFT N FROM ASBORNE STREET TURN RIGHT TO FIRST AVENUE TILL TERSBURG. | |

| | transport Department: Transport | | GAZETTE LGKZNG46-2024-FEB | | |
|----------|---|------------------------------------|--|--|--|
| | Province of KwaZulu-Natal | | REGION: ALL | | |
| 1) | Application Number: APP0166632 | 2) | Gazette Number: LGKZNG46-2024-FEB | | |
| 3) 5) | Applicant: SA MNGADI ID NO. 8502035905089 Association: SONKE LONG DISTANCE TAXI ASSOCIATION Existing Licence Holder: NOT APPLICABLE | 4) | Applicant Address: 1051 121813 STREET AVOCA DURBAN 4051 Existing Licence Holder Address: | | |
| 5) | ID NO. NOT APPLICABLE | 6) | NOT APPLICABLE | | |
| 7) | Type of application: NEW OPERATING LICENCE | 8) | Operating Licence Number: NOTAVAILABLE | | |
| 9) | Vehicle Type: MINIBUS | 10) | 1 X 15 (SEATED) + 0 (STANDING) | | |
| 11) | Region: DURBAN CENTRAL | | | | |
| 12.1 | 21004R3202M910055768 - DURBAN TO STERKSPRUIT FROM LONG DISTANCE TAXI RANK (NATAL TECHNIKON CORNER SM BECOMING N2 PROCEEDING WITH R61, TURN RIGHT AT MAGUSHENI TAXI RANK AND RETURN USING THE SAME ROUTE. | IITH STREET) I I, PASS MT FRE | N THE CITY OF DURBAN (KZN), INTO MOORE ROAD, JOINING M4 ERE, UMTATA, PASS ENGCOBO, TURN RIGHT UP TO STERSPRUIT | | |
| 12.2 | 2206LS3202Y710055759 - DURBAN TO LIBODE FROM LONG DISTANCE TAXI RANK (NATAL TECHNICON CORNER SM BECOMES N2, PROCEEDING WITH R61 TO LIBODE. RETURN ROUTE S | ITH STREET), I SAME AS PER I | N THE CITY OF DURBAN (KZN), INTO MOORE ROAD, JOIN M4 WHICH FORWARD ROUTE. | | |
| 12.3 | 2206LS32035310055761 - DURBAN TO TABANKULU. FROM LONG DISTANCE TAXI RANK (NATAL TECHNIKON CORNER SM BECOMING N2, PROCEEDING WITH R61, TURN RIGHT AT MAGUSHEN ROUTE SAME AS FORWARD ROUTE. RESTRICTIONS:ON FORWARD ROUTE NO PASSENGERS BE CONVEY PASSING THE EASTERN CAPE BOARDER, BUT NO PICK UP OF PASSE IN THE AREA (NLTTA SECTION 88) | II, PASS MT. ÂL YED ALONG TH | YLIFF, TURN LEFT AT PHÙTHÍ PROCEED TO TABANKULU. RETURN E ROUTE. RETURN ROUTE DROP OFF PASSENGERS AFTER | | |
| 12.4 | 2206LS3203GK10055756 - DURBAN TO PORT ST. JOHNS. FORWARD DURBAN LONG DISTANCE TAXI RANK (NATAL TECKNIKOM JOINING M4 WHICH BECOMES N2, THEN PROCEED WITH R61, TURN I RANK. RETURN ROUTE SAME AS PER FORWARD ROUTE. | N CORNER SMI LEFT AT MAGU | TH STREET) IN THE CITY OF DURBAN (KZN) INTO MOORE ROAD, SHENI, PASS FLAGSTAFF, LUSIKISIKI UP TO PORT ST. JOHNS TAXI | | |
| 12.5 | RETORN ROOTE SAME AS PER FORWARD ROOTE. 2206LS3203IY10055754 - DURBAN TO LUSIKISIKI. FROM LONG DISTANCE TAXI RANK (NATAL TECHNIKON CORNER SMITH STREET) IN THE CITY OF DURBAN (KZN) INTO MOORE ROAD JOINING M4, WHICH BECOMES N2, THEN PROCEED WITH R61 UP TO LUSIKISIKI TAXI RANK. RETURN SAME AS PER FORWARD ROUTE. RESTRICTIONS: NO PASSENGERS BE PICKED UP ALONG THE ROUTE ON FORWARD ROUTE. ON RETURN ROUTE NO PASSENGERS BE PICKED UP ALONG THE ROUTE ON FORWARD ROUTE. OFF | | | | |
| 12.6 | 2206LS3203JI10055758 - DURBAN TO FLAGSTAFF FROM LONG DISTANCE TAXI RANK (NATAL TECHNIKON CORNER SM BECOMING N2, PROCEEDING WITH R61, TURN LEFT AT MAGUSHENI | | | | |
| 12.7 | 2206LS32041410055766 - DURBAN TO QUEENSTOWN FROM LONG DISTANCE TAXI RANK (NATAL TECKNIKON, CORNER SM BECOMING N2, PROCEEDING WITH R61, TURN RIGHT AT MAGUSHEN ROUTESAME AS PER FORWARD ROUTE. | IITH STREET), I II, PASS MT. FF | N THE CITY OF DURBAN (KZN) INTO MOORE ROAD, JOINING M4, IERE, UMTATA, PASS ENGCOBO UP TO QUEENSTOWN.RETURN | | |
| 12.8 | 2206LS3204KM10055764 - 6. DURBAN TO KING WILLIAMSTOWN. FROM LONG DISTANCE TAXI RANK (NATAL TECHNIKON CORNER SM BECOMING N2, PROCEED WITH R61, TURN RIGHT AT MAGUSHENI, PA ENTER KING WILLIAMS TOWN APPROVED TAXI RANK. RETURN ROUTE SAME AS PER FORWARD ROUTE. | | | | |

| | | transport Department: Transport Province of KwaZulu-Natal | | GAZETTE LGKZNG46-2024-FEB REGION: ALL | | |
|------|---|--|-------------|---|--|--|
| 1) | Application Nun | nber: APP0167615 | 2) | Gazette Number: LGKZNG46-2024-FEB | | |
| 3) | Applicant: N MS ID NO. 83120155 Association: TH | | 4) | Applicant Address: PO BOX 70173 EMPANGENI 3913 | | |
| 5) | Existing Licence ID NO. NOT APF | e Holder: NOT APPLICABLE PLICABLE | 6) | Existing Licence Holder Address: NOT APPLICABLE | | |
| 7) | Type of applicat | ion: NEW OPERATING LICENCE | 8) | Operating Licence Number: NOTAVAILABLE | | |
| 9) | Vehicle Type: M | INIBUS | 10) | 1 X 15 (SEATED) + 0 (STANDING) | | |
| 11) | Region: KING C | ETSHWAYO | | | | |
| 12.1 | FROM DONDOTI PICK UP AND DF | | ND DROP OFF | IT, PICK UP AND DROP OFF PASSENGERS, AND PHATHANE STORE, PASSENGERS, CINCI STORE, PICK UP AND DROP OFF E ROUTE AND LOAD. | | |
| 12.2 | FROM DONDOTI GRAVEL ROAD, INTERSECTION | PASS THANDAZA STORE, PICK UP AND DROP OFF PAS | SENGERS, P | HU SCHOOL, PICK UP AND DROP OFF PASSENGERS, ALONG ROCEED TO KWAMBONAMBI VILLAGE AND ENTER TO N2 AT TO NSELENI AND RICHARDS BAY INTERSECTION, TURN TO | | |
| 12.3 | FROM PHATHAN GRAVEL ROAD, | 2207XJ2207W300054698 - PHATHANE TO RICHARDS BAY FROM PHATHANE STORE TO RICHARDSBAY, PASS NKANYEZI STORE, PICK UP AND DROP OFF PASSENGERS AT DONDOTHA TAXI RANK, ALONG WITH GRAVEL ROAD, PASS LAMULA VILLAGE, PICK UP AND DROP OFF PASSENGERS, CROSS TO NSELENI TOWNSHIP, PASS NSELENI TAXI RANK, STRAIGHT TO RICHARDSBAY RANK AND BACK ON THE SAME ROUTE WITH LOAD. | | | | |
| 12.4 | 2207XJ2207XJ00054695 - EFUYENI TO EMPANGENI FROM EFUYENI WARD 13 VILLAGE TO EMPANGENI LOT 63 RANK, PASS MAKHWEZINI STORE, PICK UP AND DROP OFF PASSENGERS, SHAYAMOYA VILLAGE, PICK UP AND DROP OFF PASSENGERS, NTUTHUNGA VILLAGE, DONDOTHA TAXI RANK, PICK UP AND DROP OFF PASSENGERS AND BACK AT THE SAME ROUTE LOAD. | | | | | |
| 12.5 | FROM PHATHAN AND DROP OFF | PASSENGERS, MBABE STORE, PICK UP AND DROP OFF | F PASSENGE | K UP AND DROP OFF PASSENGERS, BHUBHUBHU SCHOOL, PICK RS, ZONZA, PICK UP AND DROP OFF ALONG WIOTH OLD T 63 TAXI RANK, BACK WITH SAME ROUTE WITH LOAD. | | |
| 12.6 | FROM PHATHAN AND DROP OFF | PASSENGERS, MBABE STORE, PICK UP AND DROP OFF | F PASSENGE | CK UP AND DROP OFF PASSENGERS, BHUBHUBHU SCHOOL, PICK RS, ZONZA, PICK UP AND DROP OFF ALONG WIOTH OLD T 63 TAXI RANK, BACK WITH SAME ROUTE WITH LOAD. | | |

| | transport Department: Transport Province of KwaZulu-Natal | | GAZETTE LGKZNG46-2024-FEB REGION: ALL | |
|---|--|---|--|--|
| Application Num | iber: APP0168689 | 2) | Gazette Number: LGKZNG46-2024-FEB | |
| ID NO. 46022152 | 59085 | 4) | Applicant Address: P O BOX 2961 ESIKHAWINI 3887 | |
| | | 6) | Existing Licence Holder Address: NOT APPLICABLE | |
| Type of applicati | ion: NEW OPERATING LICENCE | 8) | Operating Licence Number: LGKZN0703000168 | |
| Vehicle Type: MI | INIBUS | 10) | 1 X 15 (SEATED) + 0 (STANDING) | |
| Region: KING CE | ETSHWAYO | | | |
| 2207W32207XJ00 | 0053113 - CHIBINI TO EMPANGENI | | | |
| RIGHT TO ZULM | ET CENTRE AT B. RANK VIA TANNER ROAD TO MAIN RO | | | |
| 20019B20017l000 | 53114 - GREEN TO EMPANGENI | | | |
| CENTRE AT B. R. | ANK AND GO TO EMPANGENI TOWN, MAIN ROAD TURN | | | |
| 2207XJ2207XJ00 | 053115 - MANZAMNYAMA TO EMPANGENI | | | |
| FROM MANZAMYAMA P525 ROAD VIA VULINDLELA N2 R102 VIA CHIBINI TO N2 R102 STRAIGHT TO EMPANGENI TURN RIGHT TO TANNER ROAD TURN RIGHT ZULMET CENTRE AT B. RANK AND GO TO EMPANGENI MAIN ROAD, TURN RIGHT MAXWELL STREET AND TURN LEFT BYRENE STREET TO LOT 63 RANK AND RETURN TO MANZAMYAMA. | | | | |
| 2207YK2207XJ00 | 053116 - PORT DUNFORD TO EMPANGENI | | | |
| RANK. GO TO TA | ANNER ROAD TO MAIN ROAD EMPANGENI TOWN. TUR | N RIGHT MAX | WELL STREET AND TURN LEFT BYRNE STREET AND RETURN TO | |
| 2207W32207W30 | 0053122 - VULINDLELA TO MTHUNZINI | | | |
| FROM VULINDLE | LA TO N2 R102 TO MTHUNZINI P537 ROAD STRAIGHT T | O RANK AT M | ITHUNZINI VIA AND BACK TO VULINDLELA LOCATION. | |
| | Applicant: MH K ID NO. 46022152 Association: DL/ Existing Licence ID NO. NOT APP Type of applicat Vehicle Type: M Region: KING CI 2207W32207XJ00 FROM CHIBINI T RIGHT TO ZULM BYRNE STREET 20019B200171000 FROM GREEN P/ CENTRE AT B. R AND RETURN TC 2207XJ2207XJ00 FROM MANZAMY RIGHT ZULMET (63 RANK AND RE 2207YK2207XJ00 FROM PORT DUI RANK. GO TO T/ PORT DUNFORD 2207W32207W30 | Department: Transport Province of KwaZulu-Natal Application Number: APP0168689 Applicant: MH KANYILE ID NO. 4602215259085 Association: DLANGEZWA / PORT DUNFORD T.O.A Existing Licence Holder: NOT APPLICABLE ID NO. NOT APPLICABLE ID NO. NOT APPLICABLE ID NO. NOT APPLICABLE Zype of application: NEW OPERATING LICENCE Vehicle Type: MINIBUS Region: KING CETSHWAYO 2207W32207XJ00053113 - CHIBINI TO EMPANGENI FROM CHIBINI TO N2 R102 ROAD VIA CALUZA ROAD P518 ZULULAND U RIGHT TO ZULMET CENTRE AT B. RANK VAT ATAINER ROAD TO MAIN RO BYRNE STREET TO LOT 63 RANK AND RETURN TO CHIBINI. 20019B20017I00053114 - GREEN TO EMPANGENI FROM GREEN P525 ROAD VIA HLANGENYUKE MANZAMYAMA P525 ROA CENTRE AT B. RANK AND GO TO EMPANGENI FROM GREEN P525 ROAD VIA HLANGENYUKE MANZAMYAMA P525 ROA CENTRE AT B. RANK AND GO TO EMPANGENI FROM GREEN P525 ROAD VIA HLANGENYUKE MANZAMYAMA P525 ROA CENTRE AT B. RANK AND GO TO EMPANGENI FROM MANZAMYAMA P525 ROAD VIA VULINDLELA N2 R102 VIA CHIBINI RIGHT ZULMET CENTRE AT B. RANK AND GO TO EMPANGENI FROM MANZAMYAMA P525 ROAD VIA VULINDLELA N2 R102 VIA CHIBINI RIGHT ZULMET CENTRE AT B. RANK AND GO TO EMPANGENI FROM PORT DUNFORD P535 ROAD VIA N3 R102 PICKING UP TO EMPAN RANK. GO TO TANNER ROAD TO MAIN ROAD EMPANGENI TOWN. TUR PORT DUNFORD.RESTRICTED FROM PICKING UP ON RETURN LEG AT 2207W32207W300053122 - VULINDLELA TO MTHUNZINI | Department: Transport Province of KwaZulu-Natal Application Number: APP0168689 2) Applicant: MH KANYILE 4) D NO. 4602215259085 4 Association: DLANGEZWA / PORT DUNFORD T.O.A 6 Existing Licence Holder: NOT APPLICABLE 6) D NO. NOT APPLICABLE 6) Region: KING CETSHWAYO 10) Region: KING CETSHWAYO 10) Region: KING CETSHWAYO 10) Region: KING CETSHWAYO 10) Region: KING CETSHWAYO 20019B20017100053113 - CHIBINI TO EMPANGENI FROM CHIBINI TO N2 R102 ROAD VIA CALUZA ROAD P518 ZULULAND UNIVERSITY S RIGHT TO ZULMET CENTRE AT B. RANK VIA TANNER ROAD TO MAIN ROAD EMPANG BYRNE STREET TO LOT 63 RANK AND RETURN TO CHIBINI. 20019B20017100053114 - GREEN TO EMPANGENI FROM GREEN P525 ROAD VIA HLANGENYUKE MANZAMYAMA P525 ROAD VIA CHIBIN CENTRE AT B. RANK AND GO TO EMPANGENI TOWN, MAIN ROAD TURN RIGHT MAXI AND RETURN TO GREEN. 2207XJ2207XJ00053115 - MANZAMNYAMA TO EMPANGENI FROM MANZAMYAM P525 ROAD VIA VULINDLELA N2 R102 VIA CHIBINI TO N2 R102 RIGHT ZULMET CENTRE AT B. RANK AND GO TO EMPANGENI MAIN ROAD, TURN RIG B3 RANK AND RETURN TO MANZAMYAMA. 2207YK2207XJ00053116 - PORT DUNFORD TO EMPANGENI FROM PORT DUNFORD P535 ROAD VIA N3 R102 PICKING UP TO EMPANGENI TURN RIG B3 RANK AND RETURN TO MANZAMYAMA. <t< td=""></t<> | |

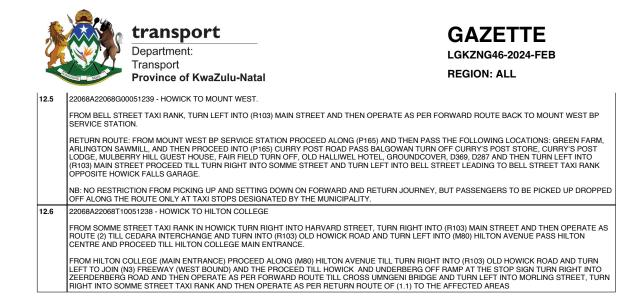
| | | transport Department: Transport Province of KwaZulu-Natal | | GAZETTE LGKZNG46-2024-FEB REGION: ALL | | |
|-----------|---|--|--|---|--|--|
| 1) | Application Nun | ber: APP0168196 | 2) | Gazette Number: LGKZNG46-2024-FEB | | |
| 3) | ID NO. 2016/360 | NILE INVESTMENT(PTY)LTD 366/07 IPRIVER TAXI ASSOCIATION | 4) | Applicant Address: P.O BOX 74 WASBANK 2920 | | |
| 5) | Existing Licence ID NO. 62073056 | e Holder: MH NSELE 39085 | 6) | Existing Licence Holder Address: P. O. BOX 1662 LADYSMITH KWAZULU - NATAL KWA-ZULU NATAL 3370 | | |
| 7) | Type of applicat | ion: NORMAL TRANSFER | 8) | Operating Licence Number: LKNKZN019373 | | |
| 9) 11) | Vehicle Type: No Region: UTHUK | | 10) | 1 X 15 (SEATED) + 0 (STANDING) | | |
| 12.1 | 2202DH2202DH0 | 0051141 - CONDITIONS/RESTRICTIONS | | | | |
| | PASSENGERS M | AY BE PICKED UP AND/OR SET DOWN ONLY AT DES | SIGNATED TAXI | RANK OR TAXI STOP, WHICH SHALL EXCLUDE BUS STOPS. | | |
| | ON THE INBOUN THE MAGISTERI | D TRIP TO DURBAN, NEWCASTLE, DUNDEE, COLEN AL OF KLIPRIVER UNTIL REACHING THE DESTINATION | SO, GREYTOWN ON RANK. | NO PASSENGERS MAY BE PICKED UP ENROUTE FROM LEAVING | | |
| | ON THE RETURN TRIP TO KKLIPRIVER, NO PASSENGERS MAY BE SET DOWN UNTIL REACHING THE MAGISTERIAL DISTRICT OF KLIPRIVER. | | | | | |
| | | KING ON PRIVATE PROPERTY IS NOT PERMITTED W BEFORE ISSUE OPERATING LICENCE. | ITHOUT PERMIS | SION OF THE LANDLORD, A COPY OF WHICH MUST BE SUPPLIED | | |
| | | THE PICKING UP OR SETTING DOWN OF PASSENGI | | COMMON ROUTE, AS CONTEMPLATED BY SECTION 88 (2) (B) OF OUTE IS NOT PERMITTED. A COPY OF SUCH AGREEMENT MUST | | |
| | | THER ON -STREET OR OFF-STREET, ONLY THE TAX VEHICLES MUST HOLD ELSEWHERE AT DESIGNATE | | ACCOMMODATED IN THE DEMARCATED AREA MAY OCCUPY THE AS. | | |
| | RANK PERMITS TOWNS AND CIT | OR LETTERS OF AUTHORITY MUST BE PRODUCED I IES. | N RESPECT OF | ALL RANKS IN MUNICIPAL ARREARS, IN PARTICULAR MAJOR | | |
| | GOOD FAITH AN | D THAT SUCH ROUTE WILL BE INVALID SHOULD IT 1 | FRANSPIRE THA ECT OR FALSE I | DNDITION THAT IT HAS BEEN APPROVED AND ALLOCATED IN T THE ROUTE OR PORTION THEREOF WILL, OR HAS CAUSED NFORMATION SUPPLIED TO THE BOARD OR AS A RESULT OF AN E BOARD FOR CORRECTION. | | |
| | THE VEHICLE M | JST BE COVERED BY MOTOR VEHICLE INSURANCE | AS WELL AS PE | RSONAL LIABILITY INSURANCE. | | |
| 12.2 | INBOUND FROM OFFLOAD INTO I OFFLOAD TURN CRAWSHAW RO OUTBOUND FRO 11 OR FROM ILL | WATIWANE STATION TURN OFF LOAD AND OFFLOAD LEFT INTO THOMPSON ROAD INT ILLING ROAD LOA AD INTO LYELL STREET TURN LEFT INTO LYELL STR MILLING ROAD TAXI RANK TURN LEFT INTO ILLING | TURN LEFT INTO D PROCEED BY ID AND OFFLOA REET TAXI RANK ROAD TURN RI AD INTO THOMP | PR602 ROAD TURN LEFT INTO NEWCASTLE N11 LOAD AND NEWCASTLE ROAD N11, ENDAKANE TURN OFF LOAD AND D TURN RIGHT INTO ALFREAD STREET TURN LEFT INTO C OPPOSITE OK'S AND BACK TO ILLING ROAD TAXI RANK. B GHT INTO ALFRED STREET TURN RIGHT INTO NEWCASTLE ROAD N SON ROAD TURN RIGHT INTO NEWCASTLE ROAD N11 TURN RIGHT INN RIGHT INTO WASBANK TAXI RANK. | | |

| | transport Department: Transport Province of KwaZulu-Natal | | GAZETTE LGKZNG46-2024-FEB REGION: ALL | | |
|------|--|--|--|--|--|
| 1) | Application Number: APP0168530 | 2) | Gazette Number: LGKZNG46-2024-FEB | | |
| 3) | Applicant: HP ZIBANI ID NO. 5205030295083 Association: ESIKHAWINI TAXI ASSOCIATION | 4) | Applicant Address: P O BOX 23632 KWA-DLANGEZWA 3886 | | |
| 5) | Existing Licence Holder: NOT APPLICABLE ID NO. NOT APPLICABLE | 6) | Existing Licence Holder Address: NOT APPLICABLE | | |
| 7) | Type of application: NEW OPERATING LICENCE | 8) | Operating Licence Number: LGKZN0703001207 | | |
| 9) | Vehicle Type: MINIBUS | 10) | 1 X 15 (SEATED) + 0 (STANDING) | | |
| 11) | Region: KING CETSHWAYO | | | | |
| 12.1 | 2207YW220B8L00179114 - ESIKHAWINI TO KWADLANGEZWA. FROM ESIKHAWINI AND THEREAFTER TURNING INTO MTHOMBONI RC ACROSS P2 (NGOYE ROAD) AND STRAIGHT INTO D361 AND THERE AF (POST OFFICE) PICKING UP PASSENGERS AT KWADLANGEZWA TAXI ROUTE DEPARTING KWADLANGEZWA TAXI RANK TO POST OFFICE, M ROAD R102 TO ESIKHAWINI TAXI RANK SITUATED AT MTHOMBENI RO RETURN ALONG THE SAME ROUTE IN RESPECT OF KTA, THE RETURN | TER TURNING RANK AND RE IFUNDO STRE AD DROP OFF | 3 RIGHT TO UNGOYE UNIVERSITY, KWADLANGEZWA TAXI RANK TURN ALONG THE SAME ROUTE IN RESPECT OF ETA AND THE ET, PICK UP AND DROP OFF PASSENGERS, STRAIGHT TO CROSS AND PICK UP, PASSENGERS AT ESIKHAWINI TAXI RANK AND | | |
| 12.2 | 2207YW2207W300050655 - ESIKHAWINI (MPEMBENI) TO RICHARDS BA | Y | | | |
| | DEPART ESIKHAWINI TAXI RANK, TURN RIGHT INTO MTHOMBONI ROAD, CARRY STRAIGHT ACROSS MDLEBE MPUMA ROBOTS ALONG D887 TO MPEMBENI (LEXON TEA ROOM), TURN BACK ALONG D887, STRAIGHT DOWN THE B10 (P106), PAST MADLANKALA, TURN RIGHT INTO R34 (JOHN ROSS PARKWAY), TURN LEFT INTO WEST CENTRAL ARTERIAL, CARRY STRAIGHT TO BULLION BOULEVARD, THEN LEFT INTO TAXI CITY RANK RICHARDSBAY, ALONG THE SAME ROUTE. | | | | |
| 12.3 | 2207YW2207W300050647 - ESIKHAWINI TO RICHARDSBAY | | | | |
| | DEPART ESIKHAWINI TAXI RANK, TURN LEFT INTO MTHOMBONI ROAD DOWN THE B10 (P106), PAST MADLANKALA, TURN RIGHT INTO R34 (JK INTO BULLION BOULEVARD, THEN TURN LEFT INTO TAXI CITY RANK F | OHN ROSS PA | RKWAY), TURN LEFT WEST CENTRAL ARTERIAL CARRY STRAIGHT | | |
| 12.4 | 2207YW2207XJ00050654 - ESIKHAWINI TO EMPANGENI LOT 63 | | | | |
| | DEPART ESIKHAWINI RANK, TURN LEFT INTO MTHOMBONI ROAD, STF PARKWAY), STRAIGHT INTO MAIN ROAD, OFF LOADING AT SPEEDY, T TOTAL GARAGE, TURN RIGHT INTO MAXWELL STREET, THEN LEFT IN | URN LEFT INT | O PRESIDENT SWART AVENUE, OFF LOADING AT CENTRAL PARK, | | |
| 12.5 | 2207YW2207W300050648 - ESIKHAWINI TO RICHARDS BAY VIA ALTON | | | | |
| | 2. DEPART ESIKHAWINI RANK, LEFT INTO MTHOMBONI ROAD, RIGHT INTO MDLEBE MPUMA (EAST), INTO MELONI (P106), CARRY ON STRAIGHT DOWN THE B10 (P106), PAST MADLANKALA, TURN RIGHT INTO R34 (JOHN ROSS PARKWAY), TURN RIGHT INTO ALUMINA ALLEE, 100 METRES AWAY FROM THE ROAD, OFF LOADING AT BUS STOP (MARINGINI), RETURN. STRAIGHT ACROSS ALUMINA ALLEE, OFF LOADING AT AMALGAMATED, ENGINE GARAGE, IKHWEZI DEPORT BELL, SHELL GARAGE, ZCBF, DOLLAR DRIVE, TURN RIGHT AND LEFT INTO BULLION BOULEVARD AND TURN LEFT INTO TAXI RANK RICHARDSBAY, AND RETURN ALONG THE SAME ROUTE. | | | | |
| 12.6 | 2207YW2207XJ00050650 - ESIKHAWINI TO EMPANGENI RAIL | | | | |
| | DEPART ESIKHAWINI RANK, TURN LEFT INTO MTHOMBONI ROAD, CARRY STRAIGHT INTO D1567, TURN RIGHT INTO N2 (FREEWAY), TURN LEFT INTO R34 (JOHN ROSS PARKWAY), STRAIGHT INTO TANNER ROAD, OFF LOADING AT KENTUCKY, POST OFFICE, EMRICMOTORS AND TURN LEFT INTO B RANK, OFF LOADING THEN TURN INTO MAIN ROAD, TURN LEFT AND RIGHT GRANTHAM HIGHWAY, BACK INTO R34, TURN RIGHT INTO MAXWELL STREET, THEN LEFT INTO LOT 63 TAXI RANK, TURN RIGHT INTO N2 (NGOYA X ROADS) STRAIGHT TO EMPANGNI CIRCLE, LEFT INTO LOT 63, TAXI RANK, THEN RIGHT INTO B-RANK, TURN RIGHT INTO TANNER ROAD, TURN LEFT INTO MAXWELL STREET, LEFT INTO LOT 63, TAXI RANK EMPANGENI AND RETURN ALONG THE SAME ROUTE. | | | | |
| 12.7 | 2207YW2207XJ00050657 - ESIKHAWINI (PORT DUNFORD) TO EMPANG | ENI | | | |
| | DEPART ESIKHAWINI RANK TO PORT DUNFORD, ALONG D537 TO KW/ STRAIGHT TO MASONGO X ROADS, TURN LEFT INTO MDLEBE MPUMA MADLANKAL, TURN LEFT INTO R34 (JOHN ROSS PARKWAY), TURN LE MOTORS, LEFT INTO B-RANK, BACK INTO MAIN ROAD, LEFT AND RIGH INTO LOT 63 TAXI RANK EMPANGNI, AND RETURN ALONG THE SAME | A, RIGHT INTO FT INTO TANN IT INTO GRAN | MELONI (P106), CARRY STRAIGHT DOWNTHE B10 (P106), PAST IER ROAD, OFFLOADING AT KENTUCKY, POST OFFICE, EMRIC | | |

| | | transport Department: Transport Province of KwaZulu-Natal | | GAZETTE LGKZNG46-2024-FEB REGION: ALL | |
|------|--|--|-----------------|--|--|
| 1) | Application Nur | nber: APP0168419 | 2) | Gazette Number: LGKZNG46-2024-FEB | |
| 3) | Applicant: OJK ID NO. 60061154 Association: NF | | 4) | Applicant Address: P.O. BOX 10790 MEERENSEE | |
| 5) | Existing Licence ID NO. NOT APP | e Holder: NOT APPLICABLE PLICABLE | 6) | 3901 Existing Licence Holder Address: NOT APPLICABLE | |
| 7) | Type of applicat | tion: NEW OPERATING LICENCE | 8) | Operating Licence Number: LGKZN0703001136 | |
| 9) | Vehicle Type: M | INIBUS | 10) | 1 X 15 (SEATED) + 0 (STANDING) | |
| 11) | Region: KING C | ETSHWAYO | | | |
| 12.1 | | 0052128 - NHLABANE TO MTUBATUBA J TAXI RANK INTO ZM 350, TURN RIGHT TO N2 - R [.] | 102 TO MTUBATUB | A TAXI RANK DIRECT AND RETURN. | |
| 12.2 | 2209Q92207UV10052129 - NHLABANE TO KWAMBONAMBI FROM SOKHULU TAXI RANK INTO ZM 350, CONTINUE WITH ZM 350 AND CROSS N2 R102 TO KWA-MBONAMBI TAXI RANK, DIRECT AND RETURN. | | | | |
| 12.3 | 2209Q92207W300052130 - NHLABANE TO RICHARDS BAY FROM SOKHULU TAXI RANK INTO ZM350, TURN LEFT TO P515, CONTINUE WITH P515, JOIN WITH D1559, TURN RIGHT INTO RBM ROAD, CONTINUE WITH P515, VIA MEERENSEE, DROP PASSENGERS ONLY, ANGLERS ROD, RIGHT TO JOHN ROSS PARKWAY R34 TO CBD TAXI RANK, RICHARDSBAY, DIRECT AND RETURN. | | | | |
| 12.4 | FROM SOKHULU | 0052131 - NHLABANE TO EMPANGENI J TAXI RANK INTO ZM350, LEFT TO P515, RIGHT TO H R34 TO EMPANGENI, A-RANK, DIRECT AND RETU | | IEERENSEE, DROP PASSENGERS ONLY, ANGLERS ROD, | |

| ð | transport Department: | | GAZETTE LGKZNG46-2024-FEB |
|------|---|---|--|
| 4 | Transport Province of KwaZulu-Natal | | REGION: ALL |
| 1) | Application Number: APP0168524 | 2) | Gazette Number: LGKZNG46-2024-FEB |
| 3) | Applicant: MW NGQULUNGA ID NO. 7003055583089 Association: MAHLABATHINI-ULUNDI TRANS. ASSOCI | 4) ATION | Applicant Address: PO BOX 84 MAHLABATHINI 3865 |
| 5) | Existing Licence Holder: PM NGQULUNGA ID NO. 8204165584087 | 6) | Existing Licence Holder Address: P O BOX 84 ULUNDI 3838 |
| 7) | Type of application: DECEASED TRANSFER | 8) | Operating Licence Number: LGKZN0803001413 |
| 9) | Vehicle Type: MINIBUS | 10) | 1 X 15 (SEATED) + 0 (STANDING) |
| 11) | Region: ZULULAND | | |
| 12.1 | STRAIGHT INTO N3. PROCEED ALONG N3 UNTIL DURBAN, TURN RIGHT INTO OSBORNE TAXI RANK (DURBAN STATIO | TURN LEFT INTO ALICE S N) OFF-LOAD AND LOAD, HLANGA RIDGE INTO N2 | ROCEED LEFT ALONG R66 UNTIL JOINING DOKODWENI RAM PLAZA TREET AND OFF-LOAD, TURN RIGHT UMNGENI ROAD (R102) AND PROCEED WITH STAMFORT HILL ROAD AND TURN RIGHT INTO NORTH OR PROCEED WITH M4 NORTH AND JOIN N2 NORTH AT 'E. |
| 12.2 | 2206YH2207XJ10051905 - ULUNDI TO EMPANGENI | | |
| | FROM ULUNDI PLAZA TAXI RANK JOIN PRINCESS MAGOGO BIYELA STREET TO OK TAXI RANK, OFFLOADING AND LOAI PLAZA TAXI RANK USING THE SAME ROUTE. | ROAD AND PROCEED T DING , REJOIN R34 TO M | O KIND DINIZULU HIGHWAY (R66) AND JOIN R34 AND TURN INTO AXWELL OLD TAXI RANK LOAD AND OFF-LOAD. RETURN TO ULUNDI |
| 12.3 | 2206YH2206Y410051906 - ULUNDI TO MELMOTH FROM ULUNDI PLAZA TAXI RANK JOIN PRINCESS MAGOGO MELMOTH, TURN LEFT INTO VICTORIA STREET INTO MELM | ROAD AND PROCEED T | O KIND DINIZULU HIGHWAY (R66) AND JOIN R34, TURN LEFT TO IN TO LU LINDL PLAZA TAXI BANK LISING THE SAME BOUTE |
| 12.4 | 2206YH2207J510051907 - ULUNDI TO VRYHEID FROM ULUNDI PLAZA TAXI RANK JOIN PRINCESS MAGOGC PROCEED ALONG THE ROAD INTO VRYHEID AND JOIN CHI | ROAD AND PROCEED T | O KIND DINIZULU HIGHWAY (R66). TURN LEFT INTO R34 AND HEID PLAZA TAXI RANK, OFF-LOAD AND LOAD. PROCEED TO URN TO ULUNDI PLAZA TAXI RANK USING THE SAME ROUTE. |
| 12.5 | 2206YH22076I10051908 - ULUNDI TO NONGOMA | | |
| | FROM ULUNDI PLAZA TAXI RANK JOIN PRINCESS MAGOGO TO NONGOMA, OFF-LOAD AND LOAD. RETURN TO ULUNDI | ROAD AND PROCEED T | O KIND DINIZULU HIGHWAY, TURN RIGHT INTO R66 AND PROCEED 3 THE SAME ROUTE. |
| 12.6 | 2206YH2209QU10051910 - ULUNDI TO MANDINI | | |
| | SAME ROUTE. | ROAD AND JOIN R66, PI CEED TO MANDINI PLAZ | ROCEED UNTIL JOINING R102 AND TURN RIGHT PASSING A TAXI RANK. RETURN TO ULUNDI PLAZA TAXI RANK USING THE |
| 12.7 | 2206YH11008Z10051912 - ULUNDI TO JOHANNESBURG | | |
| | PASSING VOLKRUST AND JOIN N3 NORTH AND TURN LEFT | INTO VOSLOORUS TAXI I RIGHT INTO DEVILLIERS | NUTH, PROCEED AND JOIN R34 NORTH, JOIN N11 NORTH TO R23 RANK, OFFLOAD AND REJOIN N3 NORTH. JOIN M1 NORTH INTO M2 5 STREET AND TURN LEFT INTO WANDERERS STREET, PARK CITY HE SAME ROUTE. |
| 12.8 | 2206YH2207EP10051913 - ULUNDI TO NKANDLA | | |
| | PROCEED TO NKANDLA TAXI RANK, OFF-LOAD AND LOAD. | RETURN TO ULUNDI PL | NUTH AND JOIN R68 NORTH. TURN LEFT INTO NKANDLA ROAD AND AZA TAXI RANK USING THE SAME ROUTE. |
| 12.9 | 2206YH2206YH00051915 - ULUNDI TO NQUTHU VIA BABANA | NGO | |
| | FROM ULUNDI PLAZA TAXI RANK JOIN PRINCESS MAGOGC TAXI RANK. PROCEED ALONG R68 TO NQUTHU TAXI RANK ROUTE. | ROAD AND JOIN R66 SC , OFF-LOAD AND LOAD. | DUTH AND JOIN R68 TO BABANANGO, OFF-LOAD AT BABANANGO RETURN BACK TO ULUNDI PLAZA TAXI RANK USING THE SAME |

| No. | transport Department: Transport Province of KwaZulu-Natal | | GAZETTE LGKZNG46-2024-FEB REGION: ALL |
|----------|---|---|---|
|) | Application Number: APP0169937 | 2) | Gazette Number: LGKZNG46-2024-FEB |
| 3) | Applicant: PB ZUMA ID NO. 6506061066080 Association: MIDLANDS TAXI ASSOCIATION | 4) | Applicant Address: 310 DUBE ROAD MPOPHOMENI TOWNSHIP MERRIVALE 3201 |
| 5) | Existing Licence Holder: NOT APPLICABLE ID NO. NOT APPLICABLE | 6) | Existing Licence Holder Address: NOT APPLICABLE |
| 7) 9) | Type of application: NEW OPERATING LICENCE Vehicle Type: MINIBUS | 8) 10) | Operating Licence Number: NOTAVAILABLE 1 X 14 (SEATED) + 0 (STANDING) |
| 2.1 | Region: UMGUNGUNDLOVU 22068322068T10051237 - MPOPHOMENI TO PIETERMARITZBURG | | |
| | FROM MPOPHOMENI TAXI RANK PROCEED INTO MANDELA HIGHW, RIGHT TO JOIN (N3) FREEWAY (EAST BOUND) AND THEN OPERATE FROM MASUKWANE TAXI RANK, TURN LEFT INTO (M70) CHURCH S TILL HOWICK AND UNDERBERG OFF RAMP, AT THE STOP SIGN, TU ROUTE BACK TO MPOPHOMENI. NB: RESTRICTED FROM PICKING UP ON FORWARD ROUTE BETWEI | AS PER ROUTE TREET, TURN LE RN LEFT INTO (R EN CHATTERTON | (2) TO MASUKWANE TAXI RANK IN PIETERMARITZBURG. FT TO JOIN (N3) FREEWAY (WEST BOUND) AND THEN PROCEED 617) BOSTON ROAD AND THEN OPERATE AS PER FORWARD |
| | BOSHOFF STREET, ONLY PICK UP MPOPHOMENI AND INTENDED P CHARGE, BUT PASSENGERS TO BE DROPPED OFF ALONG THE RO | | |
| | FROM APPROVED TAXI RANK IN HOWICK, SOMME STREET TURN R PASS THE FOLLOWING LOCATIONS SARMCOL, MIDLANDS HOSPIT/ ROAD, TURN RIGHT AT TRAFFIC LIGHTS AT MERRIVALE SHELL SEF STORES, TUMBLE ROAD, EMAKAMINI, N.P.B. AND THEN TURN RIGH CHRIS HANI HIGHWAY THEN TURN LEFT INTO MHLONGO ROAD AT PASS MPOPHOMENI TAXI RANK PROCEED ALONG THE SAME ROAD EBUMNANDINI, MPOPHOMENI CEMENTARY AND WARD 8 (EMASHII FROM WARD 8 (EMASHINGENI), MPOPHOMENI CEMENTARY AND E RANK AND EMHLANGENI THEN TURN RIGHT INTO (R617) BOSTON F THEN TURN LEFT INTO MORLING STREET, TURN RIGHT INTO SOMM STREET AND THEN TURN LEFT INTO MAIN STREET PASS HALFWAY LEFT INTO GREENDALE SHOPPING CENTRE AND THEN RETURN AL INTO MARE STREET, TURN RIGHT INTO KARKLOOF ROAD AND PRI TURN INTO SOMME STREET. TAXI RANK. | AL (ENKAMBINI), AVICE STATION), ST. ANNE TRANS D TILL PASS TRAIN NGENI). BUMNANDINI OP GOAD AND THEN ME STREET TAXI (TOYOTA, MINIS STRE | GREENFIELD, ESOKENI AND THEN PROCEED INTO ZEEDERBERG TURN RIGHT INTO R617 BOSTON ROAD AND THEN PASS SATAN A HIGHWAY, TURN RIGHT INTO TAMBO ROAD, TURN LEFT INTO SITS TAXI RANK, TURN RIGHT INTO MANDELA HIGHWAY THEN NSITS TAXI RANK AT ANGLICAN CHURCH THEN PROCEED TO "ERATE ALONG MANDELA HIGHWAY TILL PASS MPOPHOMENI TAX FOLLOW FORWARD ROUTE TILL CROSS UMNGENI BRIDGE AND RANK THEN PROCEED STRAIGHT CROSS HARVARD STREET, BEL MARKET, ROMAN CATHOLIC CHURCH, SUNFIELD AND THEN TURN IET TILL TURN LEFT INTO GUSH AVE AT MINI MARKET. TURN RIGH |
| 2.3 | 22068A22068A00051240 - HOWICK TO KARKLOOF | | |
| | FROM BELL STREET TAXI RANK TURN LEFT INTO (R103) MAIN STRE FORWARD ROUTE BACK TO KARKLOOF. RETURN ROUTE. | EET TURN RIGHT | INTO (P141) KARKLOOF ROAD AND THEN OPERATE AS PER |
| | FROM KARKLOOF RESERVE WEST (GUY FARM) OPERATE ALONG (PROCEED TILL TURN LEFT INTO (R103) MAIN STREET AND TURN R ALTERNATIVE ROUTE. | | |
| | FROM BELL STREET TAXI RANK TURN LEFT INTO (R103) MAIN STR RESERVE WEST (GUY FARM). | EET AND THEN C | PPERATE AS PER FORWARD ROUTE BACK TO KARKLOOF |
| | RETURN ROUTE. | | |
| | FROM KARKLOOF RESERVE WEST (GUY FARM) OPERATE ALONG (STREET AND THEN OPERATE AS PER ROUTE (9) TO BELL STREET | | T INTO (P165) CURRYS POST ROAD TURN LEFT INTO (R103) MAIN |
| 2.4 | 22068A22068A00051961 - CONDITIONS/RESTRICTIONS | | |
| | 1. PASSENGERS MAY BE PICKED UP AND/OR SET DOWN ONLY AT I | | |
| | 2. ENTRY OR RANKING ON PRIVATE PROPERTY IS NOT PERMITTED SUPPLIED TO THE BOARD BEFORE ISSUE OPERATING LICENCE. | | · |
| | 3.WITHOUT HAVING ENTERED INTO AN AGREEMENT WITH OTHER OF ACT 22 OF 2000, THE PICKING UP OR SETTING DOWN OF PASS MUST BE SUPPLIED TO THE BOARD. | OPERATORS OF SENGERS ON SU | N A COMMON ROUTE, AS CONTEMPLATED BY SECTION 88 (2) (B) JCH ROUTE IS NOT PERMITTED. A COPY OF SUCH AGREEMENT |
| | 4. AT RANKS, WHETHER ON -STREET OR OFF-STREET, ONLY THE T THE RANK, EXCESS VEHICLES MUST HOLD ELSEWHERE AT DESIG | | |
| | 5. RANK PERMITS OR LETTERS OF AUTHORITY MUST BE PRODUCE TOWNS AND CITIES. | ED IN RESPECT | OF ALL RANKS IN MUNICIPAL ARREARS, IN PARTICULAR MAJOR |
| | 6. THE ALLOCATION OF ANY ROUTE OR PORTION OF A ROUTE IS S GOOD FAITH AND THAT SUCH ROUTE WILL BE INVALID SHOULD IT CONFLICT DUE TO IT HAVING BEEN APPROVED BASED ON INCOR ERROR. IN SUCH INSTANCE THE OPERATING LICENCE MUST BE F | TRANSPIRE TH RECT OR FALSE | IAT THE ROUTE OR PORTION THEREOF WILL, OR HAS CAUSED INFORMATION SUPPLIED TO THE BOARD OR AS A RESULT OF AI |
| | | | |



| | | transport Department: Transport Province of KwaZulu-Natal | | GAZETTE LGKZNG46-2024-FEB REGION: ALL |
|------|---|--|--|---|
| 1) | Application Nun | iber: APP0169752 | 2) | Gazette Number: LGKZNG46-2024-FEB |
| 3) | Applicant: TR M ID NO. 82071852 Association: NC | 39087 | 4) | Applicant Address: PO BOX 46 SWAART-MFOLOZI 3115 |
| 5) | Existing Licence ID NO. NOT APP | e Holder: NOT APPLICABLE LICABLE | 6) | Existing Licence Holder Address: NOT APPLICABLE |
| 7) | Type of applicat | ion: NEW OPERATING LICENCE | 8) | Operating Licence Number: NOTAVAILABLE |
| 9) | Vehicle Type: M | INIBUS | 10) | 1 X 15 (SEATED) + 0 (STANDING) |
| 11) | Region: UTHUK | ELA | | |
| 12.1 | MDLALOSE HOM FROM MDLALOS TURNING LETT (PICK UP ONE CF THEN TURN RIG NKABINDE HOM NGUBANE HOME ROAD, THEN PR AMAKHWATHA F THEN TURN LEF | DN THE SMALL GRAVEL ROAD THEN PROCEED TO PICK IILD FROM MBOKAZI HOME AND THEN TURN RIGHT THI HT AGAIN ON A SMALL DIRT ROAD, PICK UP ONE CHILD E THEN TURN LEFT THEN RIGHT REJOINING THE MAIN E AND PICK UP ONE CHILD ON THE SAME ROAD PICK UI OCEED UNTIL R34 HEADING TO VRYHEID, TURN RIGHT RIMARY SCHOOL. THEN PROCEED TO VRYHEID TOWN | LEFT, PICK U (UP ONE CHI EN PROCEED) FROM MCHI ROAD, TURN P ONE CHILD TO JOIN STFI ENTERING U | P TWO CHILDREN FROM BUTHELEZI HOME THEN PROCEED ILD FROM NKOSI HOME THEN PROCEED TURN LEFT AND THEN TO PICK TWO CHILDREN FROM ZUNGU HOME THEN TURN RIGHT JNU HOME ALONG THE SAME ROAD PICK UP ONE CHILD FROM LEFT ON ANOTHER SMALL DIRT ROAD THEN PROCEED TO FROM HLONGWANE HOME THEN TURN RIGHT ON THE MAIN ETCH CRESCENT AND PROCEED TO DROP OFF SIX CHILDREN AT ISING CHURCH STREET, THEN TURN LEFT ON HIGH STREET, REN AT KOKKEWIET SCHOOL. IN THE AFTERNOON USE THE SAME |

| | | transport Department: Transport Province of KwaZulu-Natal | | GAZETTE LGKZNG46-2024-FEB REGION: ALL |
|------|---|--|------------------|--|
| 1) | Application Nun | nber: APP0169195 | 2) | Gazette Number: LGKZNG46-2024-FEB |
| 3) | Applicant: GZ N ID NO. 81092357 Association: NC | /93081 | 4) | Applicant Address: 56 GOOD HOPE STREET VAN RIEBEEK PARK LADYSMITH 3370 |
| 5) | Existing Licence ID NO. NOT APP | Beholder: NOT APPLICABLE CLICABLE | 6) | Existing Licence Holder Address: NOT APPLICABLE |
| 7) | Type of applicat | ion: NEW OPERATING LICENCE | 8) | Operating Licence Number: NOTAVAILABLE |
| 9) | Vehicle Type: M | OTORCAR | 10) | 1 X 6 (SEATED) + 0 (STANDING) |
| 11) | Region: UTHUK | ELA | | |
| 12.1 | KZPRERC295824 | 40 - FROM NO.56 GOOD HOPE STREET, VAN RIEE | BEECK PARK TO PO | INTS WITHIN 50KM RADIUS AND RETURN. |

| | | transport | | GAZETTE |
|-------|--|---|----------------------|--|
| 2 | | Department: Transport Province of KwaZulu-Natal | | LGKZNG46-2024-FEB REGION: ALL |
| | SAME SAME | | | |
| 1) | | nber: APP0168501 | 2) | Gazette Number: LGKZNG46-2024-FEB |
| 3) | Applicant: BT G ID NO. 57061152 Association: B-F | | 4) | Applicant Address: P O BOX 7286 EMPANGENI RAIL 3910 |
| 5) | Existing Licence ID NO. NOT APP | e Holder: NOT APPLICABLE PLICABLE | 6) | Existing Licence Holder Address: NOT APPLICABLE |
| 7) | Type of applicat | ion: NEW OPERATING LICENCE | 8) | Operating Licence Number: LGKZN0703001127 |
| 9) | Vehicle Type: M | | 10) | 1 X 15 (SEATED) + 0 (STANDING) |
| 11) | Region: KING C | ETSHWAYO | | |
| 12.1 | | | | IGENI TURN LEFT INTO TANNER ROAD AND PROCEED TO JOIN GE, AND RETURN WITH THE SAME ROUTES TO B-RANK. |
| 12.2 | 2207XJ2207XJ00 | 049005 - B-RANK TO LOT 63 | | |
| | | | | LEFT TO JOIN R34 TO CENTRAL PARK, LOFTHEIM AND TURN |
| 12.3 | | 049006 - B-RANK TO MTUBATUBA | OCEED TO LOT 63 ANI | D RETURN ALONG THE SAME ROUTE TO B-RANK. |
| | FROM B-RANK T R102, JOIN N2 F | AXI RANK IN EMPANGENI, TURN RIGHT TO TA ROM THE SOUTH AND TURN RIGHT TO R615 T | O MTUBA, TURN RIGH | CEED AND TURN LEFT TO JOIN R34 AT THE ROBOT, TURN RIGHT T TO INKOSI MTUBATUBA ROAD AND PROCEED TO MTUBATUBA |
| 12.4 | | RETURN ALONG THE SAME ROUTE TO B-RAN 0049013 - B-RANK TO PONGOLA | IK. | |
| | TO R102 PROCE | AXI RANK IN EMPANGENI TURN RIGHT TO TAI ED AND FOLLOW N2 FROM THE SOUTH AND F TAXI RANK, RETURN ALONG THE SAME ROUT | PROCEED TO GOGELA | CEED AND TURN LEFT TO JOIN R34 AT THE ROBOT, TURN RIGHT , TURN AROUND AND PROCEED ALONG THE N2, RIGHT INTO R29 |
| 12.5 | | 0049014 - B-RANK TO HLABISA | L TO BHANK. | |
| | | | | PROCEED AND TURN LEFT TO JOIN R34 AT THE ROBOT TURN A TAXI RANK, AND RETURN WITH THE SAME ROUTE. |
| 12.6 | 2207XJ22027Q10 | 0048996 - B-RANK TO STANGER | | |
| | TURN RIGHT TO | R102, TURN RIGHT WITH R74 AND TURN LEFT | T TO KING SHAKA ROA | 02 UNTIL REACHING GINGINDLOVU, TURN LEFT INTO R66 AND D, TURN LEFT INTO LINK ROAD, TURN RIGHT TO BALCOMB ROAD COMB ROAD AND TURN RIGHT TO R102 AND RETURN WITH THE |
| 12.7 | 2207XJ2206WA1 | 0048997 - B-RANK TO MANDINI | | |
| | TURN RIGHT INT | TO SITHEBE AND PROCEED TO MANDINI. TURI ANK TURN RIGHT TO JOIN WHITE STREET ANI | N INTO WHITE STREET | D R102 AND TURN INTO R66 AND TURN RIGHT TO JOIN R102 AGA PASS SUNDUMBILI AND PROCEED TO MANDINI TAXI RANK. FRO 58 TO R102, TURN LEFT AT R102 AND RETURN ALONG THE SAME |
| 12.8 | 2207XJ2206WA1 | 0049002 - B-RANK TO GINGINDLOVU | | |
| | | AXI RANK IN EMPANGENI TO AND ALONG TAN IT TO GINGINDLOVU TAXI RANK RETURN WITH | | EED TO R102 TURN LEFT AT R66 AND TURN RIGHT TO R102 AGA) B-RANK. |
| 12.9 | | 0049007 - B-RANK TO MBAZWANA | | |
| | | TO HLUHLUWE OFF-RAMP AND JOIN R22 TO M | | IN R34 AT ROBOT, TURN RIGHT TO R102, JOIN N2 FROM SOUTH RIGHT TO MBAZWANA TAXI RANK RETURN ALONG THE SAME |
| 12.10 | - | 0049008 - B-RANK TO MKHUZE | | |
| | TO R102, JOIN N | 2 FROM THE SOUTH AND PROCEED TO MKHU | | CEED AND TURN LEFT TO JOIN R34 AT THE ROBOT TURN RIGHT ETURN ALONG THE SAME ROUTE TO B-RANK. |
| 12.11 | | 049015 - B-RANK TO NONGOMA | | |
| | PROCEED AND | JOIN N2 NORTH, AT NKADIBE TURN LEFT AND | JOIN R618 THROUGH | TURN LEFT TO JOIN R34 AT THE ROBOTS TURN RIGHT JOIN R102 HLABISA STRAIGHT TO NONGOMA, PROCEED ALONG R66 TO EFT AT NKWALINE CONTINUE WITH R34 AND PROCEED TO B-RAM |
| 12.12 | 2207XJ2100I7000 | 049016 - B-RANK TO RICHARDS BAY | | |
| | TURN LEFT TO A | | E BACK JOINING BULLI | ROAD STRAIGHT TO R34, TURN RIGHT INTO R34 AND PROCEED ON BOULEVARD STRAIGHT AND TURN LEFT TO GO TOWARDS TI HE SAME ROUTES TO B-RANK |
| 12.13 | 2207XJ2207W20 | 0049017 - B-RANK TO MEERENSEE | | |
| | | | | TURN RIGHT TO R34 STRAIGHT TO RICHARDS BAY TAXI RANK CEED STRAIGHT TO B-RANK AT EMPANGENI ALONG THE SAME |

-

| | | transport Department: Transport Province of KwaZulu-Nata | LGK | AZETTE ZNG46-2024-FEB ION: ALL |
|-------|--|---|---|---|
| 12.14 | FROM B-RANK II INTO AND PROC AND TURN LEFT WITH WARWICK RIGHT FIRST AV | EED WITH N2 TO JOIN M4 BALLITO O TO UMGENI ROAD (R102), TURN RIG AVENUE, RIGHT INTO ALICE STREET ENUE AND PROCEED WITH RIGHT H | 9, TURN RIGHT INTO R102, AT MTUNZINI GARAGE TURN LEI R MOUNT EDGECOMBE ON RAMP AND PROCEED TO DURE HT INTO LEOPOLD STREET AND PROCEED TO WARWICK A , TURN LEFT INTO OSBORNE ROAD O RANK 35 RETURN FI AND SIDE INTO STANFORD HILL ROAD, TURN RIGHT TO AR ETURN TO B-RANK ALONG THE SAME ROUTES. | BAN TURN RIGHT INTO ARGYLE ROAD AVENUE AND OFF-LOAD, PROCEED ROM OSBORNE ROAD RANK AND TURN |
| 12.15 | FROM B-RANK T RIGHT TO JOIN BHAMBANANA, | R102 PROCEED STRAIGHT AND JOIN TURN RIGHT TO JOIN P522/2 TO PHEL | IT TO JOIN TANNER ROAD AND PROCEED AND TURN LEFT THE N2 FROM THE SOUTH PROCEED ALONG N2 AND TURI ANDABA ON THE CHELE TO JOIN R22 FROM MBAZWANA / AZWANA, HLUHLUWE AND JOIN N2 STRAIGHT WITH THE S | N RIGHT TO JOIN P522/1 TO AND PROCEED ALONG R22 TO |
| 12.16 | FROM B-RANK T RIGHT TO JOIN BHAMBANANA, | R102 PROCEED STRAIGHT AND JOIN TURN RIGHT TO JOIN P522/2 TO PHEL | IT TO JOIN TANNER ROAD AND PROCEED AND TURN LEFT THE N2 FROM THE SOUTH PROCEED ALONG N2 AND TURT ANDABA ON THE CHELE TO JOIN R22 FROM MBAZWANA / AZWANA, HLUHLUWE AND JOIN N2 STRAIGHT WITH THE S | N RIGHT TO JOIN P522/1 TO AND PROCEED ALONG R22 TO |
| 12.17 | 1. PASSENGERS 2. ON THE INBO 3. ON THE RETU 4. ENTRY OR RA SUPPLIED TO TH 5. WITHOUT HAN ACT 22 OF 2000, BE SUPPLIED TO 6. AT RANKS, W | UND TRIP TO DURBAN, NO PASSENG IRN TRIP TO B-RANK EMPANGENI, NC INKING ON PRIVATE PROPERTY IS N HE BOARD ING ENTERED INTO AN AGREEMENT THE PICKING UP OR SETTING DOWN D THE BOARD. HETHER ON -STREET OR OFF - STRE | WN ON, ONLY AT DESIGNATED TAXI RANK OR TAXI STOPS ERS MAY BE PICKED UP EN ROUTE FROM THE N2, UNTIL F PASSENGERS MAY BE SET DOWN UNTIL LEAVING THE N2 DT PERMITTED WITHOUT WRITTEN PERMISSION OF THE L WITH OTHER OPERATORS ON A COMMON ROUTE, AS CO I OF PASSENGERS ON SUCH ROUTE IS NOT PERMITTED, A ET, ONLY THE TAXIS THAT CAN BE ACCOMMODATED IN THE ERE AT DESIGNATED HOLDING AREAS | REACHING THE DURBAN TAXI RANK 2 ANDLORD, A COPY OF WHICH MUST BE INTEMPLATED BY SECTION 88(2)(B) OF A COPY OF SUCH AGREEMENT MUST |

| | transport Department: Transport Province of KwaZulu-Natal | | GAZETTE LGKZNG46-2024-FEB REGION: ALL |
|------|---|---|--|
| 1) | Application Number: APP0169997 | 2) | Gazette Number: LGKZNG46-2024-FEB |
| 3) | Applicant: OQUINICATION NGONGOMA TAXIS ID NO. 2022/393504/07 Association: MKHONDENI TAXI OWNERS ASSOCIATION | 4) | Applicant Address: 26 DHERA DUN ROAD NORTHDALE PIETERMARITZBURG |
| 5) | Existing Licence Holder: NOT APPLICABLE ID NO. NOT APPLICABLE | 6) | 3201 Existing Licence Holder Address: NOT APPLICABLE |
| 7) | Type of application: NEW OPERATING LICENCE | 8) | Operating Licence Number: LGKZN0403001347 |
| 9) | Vehicle Type: MINIBUS TAXI | 10) | 1 X 9-16 (SEATED) + 0 (STANDING) |
| 11) | Region: UMGUNGUNDLOVU | | |
| 12.1 | 22068T22068T00049164 - LINCOLN MEADE TO FREEDOM SQUARE PIETI INBOUND: FROM ORIGIN AT LINCOLN MEADE TERMINUS AT CORNER GRIMTHORF INTO DUNSBY ROAD INTO GRIMTHORPE ROAD LEFT INTO MURRAY RO SURREY ROAD, INTO BOSCHOFF STREET INTO LONGMARKET STREET MARKET ROAD TO MARKET ROAD TO FREEDOM SQUARE TERMINUS. (STREET, LEFT INTO BOSCHOFF STREET AND FOLLOW SAME ROUTE A | P AND STAMF AD INTO HES LEFT INTO F DUTBOUND: F | ORD ROADS ALONG STAMFORD ROAD INTO MCPHRSON ROAD SKETH DRIVE LEFT INTO NEW ENGLAND ROAD RIGHT INTO IETIEF STREET LEFT INTO CHURCH STREET LEFT INTO OLD ROM FREEDOM SQUARE TERMINUS RIGHT INTO LONGMARKET |
| 12.2 | 22068T22068T00049165 - MKHONDENI TO FREEDOM SQUARE PIETERM. INBOUND: FROM ORIGIN AT MKHONDENI TERMINUS AT CORNER OF SHORTS RET PORTLAND ROAD, LEFT INTO CB DOWNS ROAD RIGHT INTO MARKET F LONGMARKET STREET, LEFT INTO RETEIF STREET, LEFT INTO CHURC ALTERNATIVE INBOUND: SAME AS ABOVE TO N3, TO CHURCH STREET MARKET STREET TO FREEDOM SQUARE TERMINUS OUTBOUND: FROM FREEDOM SQUARE TERMINUS INTO ARCHBELL STI DURBAN ROAD, LEFT INTO BLACKBURROW ROAD RIGHT INTO HESKET MURRAY ROAD, LEFT INTO CB DOWNES ROAD, RIGHT INTO PORTLAND CORNER SHORTS RETREAT AND LESTER BROWN ROADS. | TREAT AND L ROAD INTO N H STREET, L GREYTOWN REET, LEFT II TH DRIVE, RIC | 3 LEFT INTO DURBAN ROAD, INTO COMMERCIAL ROAD, RIGHTINTO EFT INTO OLD MARKET STREET TO FREEDOM SQUARE TERMINUS. ROAD OFF RAMPLEFT INTO CHURCH STREET LEFT INTO OLD NTOLOOP STREET, RIGHT INTO COMMERCIAL STREET, INTO SHT INTO FOXON ROAD, LEFT INTO VARLEY ROAD, RIGHT INTO |
| 12.3 | 22068T20018300049166 - LYNFIELD PARK TO FREEDOM SQUARE PIETE INBOUND: FROM LYNFIELD PARK TERMINUS INTO OLD MAIN ROAD, INTO CB DOW COMMERCIAL ROAD LEFT INTO LONGMARKET STREET, LEFT INTO RET TERMINUS AT FREEDOM SQUARE. FREEDOM SQUARE INTO ARCHBELL STREET, RIGHT INTO LOOP STREI MARKET STREET, RIGHT INTO CB DOWNES ROAD INTO OLD MAIN ROAD | VNES ROAD L TIEF STREET ET, LEFT INTO | LEFT INTO MARKET STREET LEFT INTO N3 DURBAN ROAD INTO LEFT INTO CHURCH STREET LEFT INTO OLD MARKET STREET TO OUTBOUND: FROM TERMINUS AT D COMMERCIAL ROAD, INTO DURBAN ROAD, INTO N3, LEFT INTO |

| 2 | | transport Department: Transport | | GAZETTE LGKZNG46-2024-FEB |
|------|---|--|---|---|
| | AND AND AND | Province of KwaZulu-Natal | | REGION: ALL |
| 1) | Application Nun | nber: APP0169938 | 2) | Gazette Number: LGKZNG46-2024-FEB |
| 3) | Applicant: PB Z ID NO. 65060610 Association: MII | | 4) | Applicant Address: 310 DUBE ROAD MPOPHOMENI TOWNSHIP MERRIVALE 3201 |
| 5) | Existing Licence ID NO. NOT APP | e Holder: NOT APPLICABLE LICABLE | 6) | Existing Licence Holder Address: NOT APPLICABLE |
| 7) | Type of applicat | ion: NEW OPERATING LICENCE | 8) | Operating Licence Number: NOTAVAILABLE |
| 9) | Vehicle Type: M | INIBUS | 10) | 1 X 15 (SEATED) + 0 (STANDING) |
| 11) | Region: UMGUN | | | |
| | RIGHT TO JOIN (FROM MASUKW, TILL HOWICK AN ROUTE BACK TO NB: RESTRICTEI BOSHOFF STRE CHARGE, BUT P | N3) FREEWAY (EAST BOUND) AND THEN OPERATE AS ANE TAXI RANK, TURN LEFT INTO (M70) CHURCH STRE ID UNDERBERG OFF RAMP, AT THE STOP SIGN, TURN I D MPOPHOMENI. D FROM PICKING UP ON FORWARD ROUTE BETWEEN (ET, ONLY PICK UP MPOPHOMENI AND INTENDED PASS ASSENGERS TO BE DROPPED OFF ALONG THE ROUTE | PER ROUTE ET, TURN LE LEFT INTO (R CHATTERTON ENGERS ON | INTO (R617) BOSTON ROAD AND THEN PROCEED TILL TURN (2) TO MASUKWANE TAXI RANK IN PIETERMARITZBURG. FT TO JOIN (N3) FREEWAY (WEST BOUND) AND THEN PROCEED (617) BOSTON ROAD AND THEN OPERATE AS PER FORWARD N ROAD AND CHURCH STREET, BUT AT SELGRO CENTRE ALONG LY AND CONVEY THEM TO MASUKWANE TAXI RANK FREE OF HE TAXI STOPS DESIGNATED BY THE MUNICIPALITY. |
| 12.2 | FROM APPROVE PASS THE FOLL ROAD, TURN BIG STORES, TUMBL CHRIS HANI HIG PASS MPOPHON EBUMNANDINI, T FROM WARD 8 (RANK AND EMHI THEN TURN LEF STREET AND TH LEFT INTO GREE INTO MARE STR | DWING LOCATIONS SARMCOL, MIDLANDS HOSPITAL (BHT AT TRAFFIC LIGHTS AT MERRIVALE SHELL SERVIC E ROAD, EMAKANINI, N.P.B. AND THEN TURN RIGHT IN HWAY THEN TURN LEFT INTO MHLONGO ROAD AT ST. HENI TAXI RANK PROCEED ALONG THE SAME ROAD TIL MPOPHOMENI CEMENTARY AND WARD 8 (EMASHINGE EMASHINGENI), MPOPHOMENI CEMENTARY AND EBUN JANGENI THEN TURN RIGHT INTO (R617) BOSTON ROA T INTO MORLING STREET, TURN RIGHT INTO SOMME S EN TURN LEFT INTO MAINT STREET PASS HALFWAY TO SNDALE SHOPPING CENTRE AND THEN RETURN ALONG | ENKAMBINI), E STATION, ' TO MANDEL' ANNE TRANS L PASS TRAI NI). MNANDINI OP D AND THEN STREET TAXI YOTA, MINI M G MAIN STRE | ARD STREET, TURN RIGHT INTO R103 MAIN STREET AND THEN GREENFIELD, ESOKENI AND THEN PROCEED INTO ZEEDEBBEG TURN RIGHT INTO RAT BOSTON ROAD AND THEN PASS SATAN A HIGHWAY, TURN RIGHT INTO TAMBO ROAD, TURN LEFT INTO SITS TAXI RANK, TURN RIGHT INTO MANDELA HIGHWAY THEN NSITS TAXI RANK, TURN RIGHT COMPONENT THEN PRATE ALONG MANDELA HIGHWAY TILL PASS MPOPHOMENI TAXI FOLLOW FORWARD ROUTE TILL CROSS UMNGENI BRIDGE AND RANK THEN PROCEED STRAIGHT CROSS HARVARD STREET, BELL ARKET, ROMAN CATHOLIC CHURCH, SUNFIELD AND THEN TURN TET TILL TURN LEFT INTO GUSH AVE AT MINI MARKET, TURN RIGHT O MAIN STREET AND TURN RIGHT INTO MORLING STREET AND |
| 12.3 | FROM SOMME S ROUTE (2) TILL (CENTRE AND PF FROM HILTON C LEFT TO JOIN (N ZEERDERBERG | CEDARA INTERCHANGE AND TURN INTO (R103) OLD HO ROCEED TILL HILTON COLLEGE MAIN ENTRANCE. OLLEGE (MAIN ENTRANCE) PROCEED ALONG (M80) HIL (3) FREEWAY (WEST BOUND) AND THE PROCEED TILL I | DWICK ROAD | F, TURN RIGHT INTO (R103) MAIN STREET AND THEN OPERATE AS AND TURN LEFT INTO (M80) HILTON AVENUE PASS HILTON E TILL TURN RIGHT INTO (R103) OLD HOWICK ROAD AND TURN D UNDERBERG OFF RAMP AT THE STOP SIGN TURN RIGHT INTO UMNGENI BRIDGE AND TURN LEFT INTO MORLING STREET, TURN JTE OF (1.1) TO THE AFFECTED AREAS |

| | transport Department: Transport Province of KwaZulu-Nat | al | GAZETTE LGKZNG46-2024-FEB REGION: ALL |
|------|--|---------------------------|---|
| 1) | Application Number: APP0170077 | 2) | Gazette Number: LGKZNG46-2024-FEB |
| 3) | Applicant: CWANDILE OKUHLE (PTY)LTD ID NO. 2014/110685/07 Association: NOT AVAILABLE | 4) | Applicant Address: P.O BOX 1249 AMAJUBA 2940 |
| 5) | Existing Licence Holder: NOT APPLICABLE ID NO. NOT APPLICABLE | 6) | Existing Licence Holder Address: NOT APPLICABLE |
| 7) | Type of application: NEW OPERATING LICENCE | 8) | Operating Licence Number: NOTAVAILABLE |
| 9) | Vehicle Type: OTHER | 10) | 1 X 0 (SEATED) |
| 11) | Region: UTHUKELA | | |
| 12.1 | KZPRERC2960494 - STARTING POINT 28 HARDERY S | TREET, NEWCASTLE SHOPRITE | PARKING 50KM RADIUS AND RETURN. |

| | transport Department: Transport Province of KwaZulu-Natal | | GAZETTE LGKZNG46-2024-FEB REGION: ALL | | |
|------|---|----------------------|---|--|--|
| 1) | Application Number: APP0170051 | 2) | Gazette Number: LGKZNG46-2024-FEB | | |
| 3) | Applicant: SN LINDA ID NO. 5704255757082 Association: HLAHLINDLELA TAXI ASSOCIATION | 4) | Applicant Address: P.O BOX 1344 EMONDLO 3105 | | |
| 5) | Existing Licence Holder: NOT APPLICABLE ID NO. NOT APPLICABLE | 6) | Existing Licence Holder Address: NOT APPLICABLE | | |
| 7) | Type of application: NEW OPERATING LICENCE | 8) | Operating Licence Number: NOTAVAILABLE | | |
| 9) | Vehicle Type: MINIBUS | 10) | 1 X 15 (SEATED) + 0 (STANDING) | | |
| 11) | Region: ZULULAND | | | | |
| 12.1 | 2.1 2207W31205GJ10054643 - MVUNYANE TO JOHANNESBURG FROM MVUNYANE TAXI RANK, JOIN P199 TO P258, TURN LEFT PROCEED AND JOIN NQUTU, BLOODRIVER ROAD, TURN RIGHT AND PASS BLOODRIVER TAKE R34, PASS UTRECHT, UNTIL YOU REACH N11, TURN RIGHT TO VOLKSRUST, USING R23, CONTINUE ON P4/6, THAT BECOMES P4/5, CONTINUE STANDERTON, TURN RIGHT USING P4/4 TO N3 TO HEIDELBERG, TURN TO VOSLOORUS TAXI RANK, OFF LOAD PASSENGERS AND PROCEED ALONG N3 AND PROCEED TO JOHANNESBURG TAXI RANK, OFF LOAD AND PICK UP AND RETURN ALONG THE SAME ROUTE. | | | | |
| 12.2 | 2207XJ2202BQ10054640 - MVUNYANE TO NEWCASTLE FROM MVUNYANE TAXI RANK, JOIN P199, TURN LEFT INTO P258 TO MEET R34, AND PASS UTRECHT, TURN LEFT INTO R37, INTO OSIZWENI ROAD, TI ALLEN STREET, PROCEED TO NEWCASTLE TAXI RANK AND RETURN ALOI | URN LEFT | INTO N11 TURN LEFT SHORTLY AND TURN RIGHT INTO R84 INTO | | |
| 12.3 | 2207XJ2206LS10054644 - MVUNYANE TO DURBAN FROM MNUVYANE TAXI RANK, JOIN P199 AT THE STOP SIGN, TURN RIGHT VRYHEID INTO R34 AND PASS MELMOTH, TURN RIGHT INTO R34, PASS ME R23 INTO STANGER AND PASS INTO R15 INTO FREEWAY R28, OFF RAMP B PROCEED TO BEREA MARKET AND INTO UNIVERSITY PARK TAXI RANK AN | ELMOTH I BALLITO, | NTO R32 AND PASS ESHOWE INTO R20, PASS GINGINDLOVU INTO INTO UMGENI ROAD, PASS DURBAN STATION INTO SOLDIERS WAY, | | |
| 12.4 | 2207XJ2207BP10054641 - MVUNYANE TO DUNDEE FROM MVUNYANE TAXI RANK, JOIN P199 AT THE INTERSECTION TURN LEFT INTO P258, TURN RIGHT MONDLO, AND PROCEED AND PASS NKANDE PASS GRACE INTO P54, TURN RIGHT TO BLOODRIVER, INTO R33, TURN LEFT DUNDEE TAXI RANK AND PROCEED TO, TURN TO THE RANK, OFF LOAD AND PICK UP AND RETURN ALONG THE SAME ROUTE | | | | |
| 12.5 | 2207XJ2207GY10054642 - MVUNYANE TO NQUTU FROM MVUNYANE TAXI RANK JOIN P199, AT THE INTERSECTION, TURN RI OFF LOAD AND PICK UP PASSENGERS AND RETURN ALONG THE SAME RI | | 0 P258 INTO R9, TURN LEFT AND PROCEED TO NQUTU TAXI RANK, | | |
| 12.6 | 2207XJ2207J510054638 - MVUNYANE TO VRYHEID | | | | |
| | FROM MVUHYANE TAXI RANK JOIN P199, PROCEED TO THE INTERSECTIO REACH EMONDLO, AT THE FOUR WAY STOP, TURN RIGHT AT GOBINSIMBI INTO CHURCH STREET, AND PROCEED INTO THE VRYHEID PLAZA TAXI R/ | I ROAD, T | URN LEFT R14 TO VRYHEID INTO VRYHEID ROAD, INTO R34, TURN | | |
| 12.7 | KZPRERC2728675 - MVUNYANE TO GERMISTON FROM MNVUNYANE TAXI RANK JOIN P199 BECOMING P258 PROCEED AND UTRECHT, TURN RIGHT TO N11 PROCEED PASS VOLKSRUST USING R23 G HEIDELBERG PROCEED ON N3 PASS VOSLOORUS PROCEED AND TAKE R STREET AND PROCEED STRAIGHT TO RAILWAY STREET. DROP PASSENG | CONTINUE | E PASS STANDERTON PASS BALFOUR TURN RIGHT TO JOIN N3 IN ROAD OFFRAMP JOIN ALBANY ROAD ,TURN LEFT TO JOIN JACK | | |

| | | transport Department: Transport Province of KwaZulu-Natal | | GAZETTE LGKZNG46-2024-FEB REGION: ALL |
|------|---|--|-------------------|---|
| 1) | Application Num | nber: APP0170070 | 2) | Gazette Number: LGKZNG46-2024-FEB |
| 3) | Applicant: DS M ID NO. 84070767 Association: NC | 704088 | 4) | Applicant Address: 1348 UNIT14 AZALEA PIETERMARITZBURG 3201 |
| 5) | Existing Licence ID NO. NOT APP | • Holder: NOT APPLICABLE ·LICABLE | 6) | Existing Licence Holder Address: NOT APPLICABLE |
| 7) | Type of applicat | ion: NEW OPERATING LICENCE | 8) | Operating Licence Number: NOTAVAILABLE |
| 9) | Vehicle Type: M | ETERED TAXI | 10) | 1 X 0-8 (SEATED) + 0 (STANDING) |
| 11) | Region: UMGUN | IGUNDLOVU | | |
| 12.1 | | 62 - FROM CHURCH STREET ADJACENT FREEDO RECT AND RETURN. | OM SQUARE PARK, F | PIETERMARITZBURG WITHIN THE RADIUS OF 50 (FIFTY) |

| | | transport Department: Transport Province of KwaZulu-Natal | | GAZETTE LGKZNG46-2024-FEB REGION: ALL |
|------|---|--|---------------|--|
| 1) | Application Nur | nber: APP0169297 | 2) | Gazette Number: LGKZNG46-2024-FEB |
| 3) | Applicant: ST S ID NO. 95090358 Association: OL | | 4) | Applicant Address: PO BOX 20613 EMPANGENI 3880 |
| 5) | Existing Licenc ID NO. 78081203 | e Holder: NG SHANGE 385082 | 6) | Existing Licence Holder Address: P O BOX 20613 EMPANGENI 3880 |
| 7) | Type of application | tion: NORMAL TRANSFER | 8) | Operating Licence Number: LGKZN0703000070 |
| 9) | Vehicle Type: M | IINIBUS | 10) | 1 X 15 (SEATED) + 0 (STANDING) |
| 11) | Region: KING C | ETSHWAYO | | |
| 12.1 | FROM OLD ESH | 0051587 - OLD ESHOWE TO EMPANGENIE (EKUPHUM) OWE,PICK AND DROPS EMHLALINI, ENKWALINI, KW. 1A DROP PASSENGERS TO BOXER RANK RETURN DO | AQHAMUKA, MS | |
| 12.2 | 22071T2207XJ10 | 0051588 - OLD ESHOWE (MEVAMHLOPHE) TO EMPAN | GENI | |
| | | HETHWINI, ENQATHAYI,KWAMSWELI, KHELI,QHUBAN i PICK AND DROPS TO BOXER RANK EMPANGENI. | IDABA, MANKW | ANYANENI, DIPHINI, SUNDWINI, MEVAMHLOPHE DIRECT AND |
| 12.3 | 22071T2207XJ10 | 0051590 - OLD ESHOWE (NQOLENI) TO EMPANGENI | | |
| | | ANGUBO, FASIMBA, KWAMTHEMBU, MNQADAYI, NOMI MPANGENI DIRECT AND RETURN AND DROP DOING | | NI, NGODINI, MAKHEHLE, NTSHELUNTSHELU, MNGAMPONDO TO |
| | ALTERNATIVE F | ROUTE TO EMPANGENI. | | |
| | TUBN I FET WEI | IGHTMON, STRAIGHT ALONG BIYELA STREET, TURN I | RIGHT BRYNE S | |

| | | transport | | GAZETTE |
|-----------|--|---|---|--|
| 9 | | Department: Transport | | LGKZNG46-2024-FEB |
| | Allowing Store | Province of KwaZulu-Natal | | REGION: ALL |
| 1) | Application Nu | nber: APP0170083 | 2) | Gazette Number: LGKZNG46-2024-FEB |
| 3) | Applicant: SP D ID NO. 8201315 Association: M | | 4) | Applicant Address: P.O.BOX 60338 MADADENI 2951 |
| 5) | Existing Licenc ID NO. 3910295 | e Holder: BS MCUNU 276080 | 6) | Existing Licence Holder Address: P O BOX 10211 MADADENI MADADENI KWA-ZULU NATAL 2951 |
| 7) | Type of applica | tion: DECEASED TRANSFER | 8) | Operating Licence Number: LKNKZN0119057 |
| 9) 11) | Vehicle Type: N Region: AMAJU | | 10) | 1 X 13 (SEATED) + 0 (STANDING) |
| 12.1 | FROM KWAHOF RIVERSIDE HOU SECTION 1 RAN PROCEED STR, STATION MADA NEW TOWNSHII AND TURN RIGI LEFT AT KIRKL/ SAME ROUTE T TEXTILE INDUS RIGHT AT ROBO PROCEED STR, STREET, TURN I | JSING AT FOUR WAY STOP PROCEED STRAIGHT VIA N IK PROCEED STRAIGHT TURN LEFT AT KWAMAVUSO O AIGHT TURN RIGHT AT EMBONGOLWENI CHURCH, VIA DENI AT ROBOT TURN RIGHT TO INGAGAME INTERSE TO AT KEYWAY MOTORS (MASTUKUSA) ROBOT PROCE HT INTO ALLEN STREET TO NEWCASTLE, VIA ARBOR P NND STREET, TURN RIGHT AT VOORTREKKER STREET O MADADENI TOWNSHIP. TURN RIGHT AT KEYWAY MO TRIES AND HEAVY ENGINEERING INDUSTRY), PROCEE DT VIA KARDBRO TESTING STATION, TURN RIGHT ENT IGHT. TURN RIGHT AT BE GARAGE AND BRADROWS F | ID THE RIVERS METHODIST CH CORNER HOUS BP GARAGE VI CTION,TURN R ED STRAIGHT I ARK TOWN HO PROCEED STR DTORS ROBOT ED STRAIGHT E ER HARDWICK URTHERS.INT | DIDE PROCEED STRAIGHT ON ROAD BETWEEN SECTION 3 AND UIRCH VIA SECTION 1 CLINIC AND TAXI RANK, TURN RIGHT AT THE PROCEED STRAIGHT TURN LEFT AT LUTHERAN CHURCH A AMAJUBA DISTRICT OFFICE IKHWEZI SECTION AND VIA SAPS IGHT AT THE ROBOT CROSSING INGAGANE RIVER VIA MATUKUSA VIA RAILWAY STATION KARBOCHEM, TURN LEFT ENTER ROAD N11 IUSES, PROCEED ON ALLEN STREET ENTER NEWCASTLE, TURN VIAIGHT ACROSS TERMINUS STREET TAXI RANK RETURN WITH INTO ALBERT WESSWLS ROAD VIA EMABHODINI(NEWCASLE ENGEN GARAGE VIA FOUR WAY STOP PROCEED STRAIGHT, TURN STREET, TURN LEFT AT KINGS HOTEL INTO HARDING STREET O ALLEN STREET PROCEED STRAIGHT, TURN LEFT AT KIRKLANDS ERMINUS STREET AT REVCASTLE APPROVED TAXI RANK |
| 12.2 | 2202BR2100F50 | 0057611 - MADADENI TO NEWCASTLE | | |
| | RIVERSIDE HOU SECTION 1 RAN PROCEED STR/ STATION MADA STATION MATU LEFT ENTER RC ENTER NEWCA | JSING AT FOUR WAY STOP PROCEED STRAIGHT VIA N IK PROCEED STRAIGHT, TURN LEFT AT KWAMAVUSO AIGHT, TURN RIGHT EMBONGOLWENI CHURCH, VIA BF DENI AT ROBOT, TURN RIGHT TO INGAGANE INTERSE KUSA NEW TOWNSHIP AT KEYWAY MOTORS (MATUKL) AD N11 AND TURN RIGHT INTO ALLEN STREET TO NE | METHODIST CH CORNER HOUS P GARAGE, VIA CTION, TURN I USA) ROBOT PF WCASTLE, VIA AT VOORTREF | SIDE PROCEED STRAIGHT ON ROAD BETWEEN SECTION 3 AND IURCH VIA SECTION 1 CLINIC AND TAXI RANK, TURN RIGHT AT SE PROCEED STRAIGHT, TURN LEFT AT LUTHERAN CHURCH AMAJUBA DISTRICT OFFICE IKHWEZI SECTION AND VIA SAPS RIGHT AT THE ROBOT CROSSING INGAGANE RIVER VIA RAILWAY ROCEED STRAIGHT VIA RAILWAY STATION KARBOCHEM, TURN A RBOR PARK TOWN HOUSES, PROCEED ON ALLEN STREET KKER STREET PROCEED STRAIGHT ACROSS TERMINUS STREET |
| | OR | | | |
| | ENGINEERING I KARDBRO TEST TURN RIGHT AT RIGHT INTO VO | NDUSTRY. PROCEED STRAIGHT VIA ENGINE GARAGE FING STATION, TURN RIGHT ENTER HARDWICK STREE F BP GARAGE AND BRAD LOWS FURNISHERS, INTO AL | . VIA FOUR WA ET, TURN LEFT LEN STREET P | HODINI NEWCASTLE TEXTILE INDUSTRIES AND HEAVY Y STOP PROCEED STRAIGHT, TURN RIGHT AT ROBOT VIA AT KINGS HOTEL INTO HARDING STREET PROCEED STRAIGHT, PROCEED STRAIGHT, TURN LEFT AT KIRKLAND STREET, TURN EET ENTER NEWCASTLE APPROVED TAXI RANK. RETURN WITH |
| 12.3 | FROM MADADE COLLEGE, MAG KWASBALI TAVI STRAIGHT TO E INGAGANE ROA (MATUKUSA) RO NEWCASTLE IN | ISTRATE OFFICE. OR FROM MADADENI LIBRARY, TUR ERN (BETWEEN 2 AND 3), TURN LEFT METHODIST CHL IP GARAGE, AMAJUBA DISTRICT MUNICIPALITY OFFIC ID INTERSECTION. TURN RIGHT AT THE ROBOT CROS DBOT PROCEED STRAIGHT TO RAILWAY STATION KAF TO ARBOR PARK TOWN HOUSES, PROCEED ON ALLEI CER STREET PROCEED ACROSS TERMINUS STREET E | IN RIGHT TO RO JRCH, PROCEE E, IKHWEZI SE SING INGAGAN RBOCHEM. TUF N STREET ENT | SALE, TURN RIGHT AT ROBOT, AND PROCEED TO AMAJUBA DAD INTERSECTION BETWEEN SECTION 2 AND 3, TURN LEFT TO ED TO SECTION 1 CLINIC, KHUZANI SHOPPING CENTRE, PROCEED CTION/POLICE STATION, TURN RIGHT AT ROBOT, TURN RIGHT TO UE RIVER TO MATUKUSA NEW TOWNSHIP AT KEYWAY MOTORS IN LEFT ENTER ROAD N11 AND RIGHT INTO ALLEN STREET TO ER NEWCASTLE. TURN LEFT AT KIRKLAND STREET, TURN RIGHT /ED NEWCASTLE TAXI RANK. RETURN WITH THE SAME ROUTE TO |
| 12.4 | FROM MADADE BHEKUKUPHIW TO KWASBALI T MUNICIPALITY (ROBOT, ENTER TURN ENTER R N11, TURN RIGI | A RESTAURANT, LEFT AT EHASHINI STOP TO ST JOHN 'AVERN, TURN LEFT AT METHODIST CHURCH, TO CLIN OFFICE, INTO IKHWEZI SECTION, TO MADADENI POLIC ROAD 0483 FROM UTRECHT, OSIZWENI TO NEWCAST IGHT ALLEN STREET AT KEYWAY MOTORS PROCEED IT AT ALLEN STREET TO NEWCASTLE, PROCEED ON / I STREET, PROCEED ACROSS TERMINUS STREET ENT | OPHE TO ENYO N CHURCH, TUF NIC NO.1 AT SE SE STATION, TU TLE, TURN RIGH STRAIGHT, INT ALLEN STREET | KENI SECTION 3, TURN LEFT VODACOM CONTAINERS TO RN RIGHT TOWARDS SHOPRITE CENTRE, RIGHT AT CLINIC NO.7, CTION 1 TO SECTION1, TURN LEFT AT BP GARAGE, TO AMAJUBA JRN RIGHT AT ROBOT, RIGHT AT INGAGANE INTERSECTION HT AT KEYWAY MOTORS TO EMABHODI, PROTECTION SERVICE TO RAILWAY STATION, KARBOCHEM OFF-RAMP TURN LEFT ENTER , TURN LEFT AT KIRKLAND STREET, TURN RIGHT AT D NEWCASTLE TAXI RANK. RETURN WITH SAME ROUTE TO |
| | .ALTERNATE: R STARTING POIN ENTER N11, TU | OUTE IT SAME AS ABOVE BUT AT KEYWAY MOTORS PROCE | ED STRAIGHT | TO RAILWAY STATION, TO KARBOCHEM OFF-RAMP, TURN LEFT INTO ARBOR PARK SUBURBS PROCEED ALONG TERMINUS DADENI TOWNSHIP. |

| | | transport | | GAZETTE |
|-------|---|---|--|---|
| 1 | | Department: Transport | | LGKZNG46-2024-FEB REGION: ALL |
| 405 | | Province of KwaZulu-Nata | | |
| 12.5 | FROM KWABES AND 5), VIA WAI MAGISTRATES RAILWAY STATI STATION/NEWO STREET ENTER (ISCOR PTY LTI TURN RIGHT AT RIGHT PROCEE TURN RIGHT AT TURN LEFT ENT ENTER NEWCA: APPROVED NEW | L TO WALL SHOP, VIA SURGERY, VIA I DFFICE, VIA POLICE STATION, TURN R DON, VIA KARBOCHEM, TURN LEFT OR I ASTLE HIGH SCHOOL, TURN LEFT AT I APPROVED NEWCASTLE TAXI RANK. I N, TURN OFF. TURN LEFT AT EMATSHE T-JUNCTION, TURN LEFT AT ROBOT B ON ROAD, VIA SECTION 5, AMAJUBA INGAGANE INTERSECTION. AT KEWW ER ROAD 11 AND TURN RIGHT INTO A STLE, TURN LEFT AT KIRKLAND STREE VGASTLE TAXI RANK. RETURN WITH S | L, VIA EGESINI, RIGHT AT ROAD INTERSECTION, EZINCWADINI, VIA MAZIBUYE TESTING STATION, IGHT AT INGAGANE INTERSECTION AND ROBOT. ENTER N11 ROAD, TURN RIGHT AT ALLEN STREEK KIRKLAND STREET, TURN RIGHT AT VOORTREKK AETURN WITH SAME ROUTE TO MADADENI TOWI NI AMHLOPHE PROCEED STRAIGHT VIA OLD KZI EER WHOLESALE, ENTER ROAD BETWEEN SECT COLLEGE, MAGISTRATES OFFICE AND POLICE S (AY MOTORS (MATUKUSA) ROBOT PROCEED STR LLEN STREET TO NEWCASTLE. VIA ARBOR PARK LLEN STREET TO NEWCASTLE. VIA ARBOR PARK LT, TURN RIGHT AT VOORTREKKER STREET PRO AME ROUTE TO MADADENI TOWNSHIP. | LEFT OF RIGHT VIA AMAJUBA COLLEGE, VIA AT KEYWAY MOORS PROCEED STRAIGHT VIA IT, VIA ARBOR PARK, POLICE ER STREET PROCEED ACROSS TERMINUS NSHIP OR FROM BESTER STOP T-DISJUNCTION I DEPOT, VIA WORLD OF PRAISE CHURCH, TION 2 EAST AND SECTION 5 WEST, TURN STATION PROCEED TO INGAGANE T-JUNCTION, AIGHT VIA RAILWAY STATION KARBOCHEM, TOWN HOUSES, PROCEED ON ALLEN STREET |
| 12.6 | FROM ZENZELE FOR DEAF, TUR POLICE STATIO TOWNSHIP. AT AT ROBOT, PRC OFFICE, VIA KH MADADENI POL PROCEED STRA TEXTILE INDUS PROCEED TURI KHUZANI SHOP POLICE STATIO | N LEFT CLINIC NO.5, SECTIONS, VIA NI, , TURN RIGHT TO INGGAGANE INTERS KEWAY MOTORS (MATUKUSA) ROBOT CEED. TURN LEFT AT CLINIC 3 SECTIC JZANI SHOPPING CENTER, LEFT AT BF CE STATION ROBOT, PROCEED STRAI JGHT, TURN AT KEWAY MOTORS INTO FRIES OFFLOAD AND LOAD ALL AROUT I LEFT AT CLINIC 3 SECTION 2 VIA KW JING CENTER, LEFT AT BP GARAGE VI N ROBOT, PROCEED TO NEWCASTLE | MADADENI HOSPITÁL, TURN LEFT AT THOKOZA S (TOBEKO L. P. SCHOOL, TURN LEFT OR RIGHT AM ECTION, TURN RIGHT AT THE ROBOT CROSSING TURN RIGHT AT INTERSECTION BETWEEN 5 AND DN 3 VIA KWASIBALI TAVERN, TURN LEFT AT MET P GARAGE, VIA MAGISTRATE VIA AMAJUBA DISTF GHT TURN RIGHT INTO P483 ROAD TO MATUKUS ASIPHEPHE ROAD PROCEED STRAIGHT ENTER ND TEXTILE INDUSTRIES OR RETURN WITH SAME SABALI TAVERN, LEFT AT METHODIST, IVA SECTI DR AMAGISTRATES OFFICE VIA AMAJUBA DISTRICT DR RETURN WITH SAME ROUTE TO APPROVED C | AJUBA COLLEGE, VIA MAGISTRATE OFFICE, VIA INGAGANE RIVER, VIA MATUKUSA NEW D 2 TOWARDS BEER WHOLESALE, TURN LEFT HODIST, VIA SECTION I, VIA AMAJUBA DISTRICT IGCT, VIA IKHWEZI SECTION, TURN RIGHT AT A NEW SETTLEMENT (PICK AND DROP) ALBERT WESSELS DRIVE TO NEWCASTLE E ROUTE TO MADADENI APPROVED TAXI RANK. ON 1, VIA AMAJUBA DISTRICT OFFICE, VIA VIA IKHWEZI SECTION, RIGHT AT MADADENI |
| 12.7 | FROM BREWER TURN RIGHT AC STRAIGHT, TUR ROAD INTERSE VIA AMAJUBA T OFFICE PROCE VIA RAILWAY ST TOWN HOUSES | RÖSS ROAD MOYOMUHLE TAXI RANK N LEFT ZENZELE SHOPPING CENTER N ZTION SHORT HOMES. VIA CRIPPLE CI ECHNOLOGY CENTRE, LEFT ENTER RC ED STRAIGHT TO INGAGANE RIVER, VI ATION, KARBOCHEM, TURN LEFT ENT PROCEED ON ALLEN STREET ENTER | TO NEWCASTLE ERN (KWAMSIMANGO), TURN LEFT AT BREWERY TURN RIGHT AT KWADLAMINI CORNER HOUSE E AT SECTION 5, PROCEED BETWEEN SECTIONS AI ENTRE VIA EDUCATION (OFFICE CIRCUIT OFFICE JAD FROM OLD KZT DEPOT, BEER WHOLESALER A MATUKUSA NEW TOWNSHIP. AT KEWAY MOTO ER ROAD N11 AND RETURN RIGHT INTO ALLEN S NEWCASTLE, TURN LEFT AT KIRKLAND STREET, WCASTLE TAXI RANK. RETURN WITH SAME ROUT | BETWEEN HOSPITAL AND SECTION 6, PROCEED ND MADADENI HOSPITAL TURN RIGHT AT) ROAD BETWEEN SECTION 5 OPENING VELD, , VIA AMAJUBA COLLEGE, VIA MAGISTRATE RS (MATUKUSA) ROBOT PROCEED STRAIGHT STREET TO NEWCASTLE, VIA ARBOR PARK TURN RIGHT AT VOORTREKKER STREET, |
| 12.8 | FROM N SECTIO CLINIC OR RIGH MUZIKAYISE JU BREWERY VIA N CENTRE. AT RO INGAGANE ROB ROAD. VIA LIGH LEFT AT KIRKLA | T. TURN RIGHT ENTER M SECTION. TU NIOR PRIMARY, TURN RIGHT ENTER L INGINIA SUPERMARKET, VIA MADADE BOT TURN RIGHT ENTER MAIN ROAD OT CROSS-OVER INGAGANE RIVER TU T AND TEXTILE INDUSTRIES EMABHOI | HT ENTER P SECTION ENTER ROAD FROM P1 ST JRN RIGHT AT ROAD INTERSECTION VIA DEDANG SECTION STRAIGHT TURN LEFT ON ROAD BETW NI LIGHT INDUSTRIES, VIA BINDA HARDWARE MC 2483 FROM NEWCASTLE TO OSIZWENI, BUFFALC JRN LEFT AT KEYWAY MOTORS ROBOT INTO ASI JNII TO NEWCASTLE VIA PROTECTION SERVICE T EKKER STREET PROCEED ACROSS TERMINUS S | SIFUNDE HIGH SCHOOL, TURN LEFT "EEN SECTION 7 AND SECTION 6 TO MADADENI YOMUHLE TAXI RANK AND COMMUNITY > FLATS AND UTRECHT TO NEWCASTLE AT PHEPHE ROAD ENTER ALBERT WESSELS TURN RIGHT ALLEN STREET PROCEED TURN |
| 12.9 | FROM R-SECTIC VIA ZENZELE SI AMAJUBA TECH SERVICE, TURN ASIPHEPHE RO. ALTERNATIVE F FROM EGESINI SCHOOL, TURN SUPERMARKET AMAJUBA TECH STRAIGHT, VIA PROTECTION S VOORTREKKER | HOPPING COMPLEX, VIA MADADENI H NOLOGY CENTRE, TURN LEFT ENTER LEFT AT INGAGANE INTERSECTION R 4D, PROCEED STRAIGHT ENTER ALBE OUTE SECTION 7 R VIA KHULAKAHLE CRÈCH LEFT AT L POST OFFICE BOX, TURN LI VIA MADADENI HOSPITAL, TURN RIGH NOLOGY, TURN LEFT, ENTER SECTIOI KHWEZI STATION, TURN RIGHT AT AS ERVICES, TURN RIGHT, ENTER ALLEN STREET, PROCEED ACROSS TERMIN/ | TER ROAD BETWEEN R-SECTION AND SECTION 6 SPITAL, TURN RIGHT AT INTERSECTION, VIA CRI SECTION 2, VIA AMAJUBA COLLEGE, VIA MAGIST OBOT ROAD 483, VIA MATUKUSA NEW SETTLEME RT WESSELS ROAD, VIA EMABHODINI TEXTILE AI IE, VIA MCEBOWOLWAZI PRIMARY SCHOOL, TURI EFT AT HOUSE L597, TURN RIGHT AT MAZULU HII IT AT ROAD INTERSECTION, VIA CRIPPLE CENTR AT ROAD, VIA AMAJUBA COLLEGE, VIA MAGISTR, IPHEPHE ROAD, ENTER ALBERT WESSELS ROAD STREET, PROCEED STRAIGHT, TURN LEFT AT KII AL STREET, ENTER NEWCASTLE APPROVED TAXI | IPPLE CENTRE AND VIA CIRCUIT OFFICE, VIA RATES OFFICES AND MADADENI POLICE ENT, AT AMATUKUSA ROBOT, TURN RIGHT INTO ND LIGHT INDUSTRIES. N RIGHT AT MCEBOWOLWAZI PRIMARY GH SCHOOL, TURN LEFT AT ZENZELE IE, VIA EDUCATION CIRCUIT OFFICE, VIA ATES OFFICE AND SAPS STATION, PROCEED I, VIA AMABHODINI PROCEED STRAIGHT, VIA RILAND STREET, TURN RIGHT AT |
| 12.10 | LISTER FARM/S THEKU RIVER/B AT MKHULUKHU TURN LEFT AT I ENTERPRISE, T MATERIAL SUPP NEWCASTLE TO ALBERT WESSE RIGHT INTO ALL | 2057619 - MADADENI (LISTER FARM) TO ZANANI SCHOOL GRAVEL ROAD, VIA S UTHELEZI SHOP 1087, VIA HLONIPHAN LU STORE, TURN RIGHT AT KUSAKUS OKOTHWAYO BRICK BLOCKS, TURN F JRN RIGHT AT MADADENI BREWERY V PLY STORE, STRAIGHT MOYOMUHLE T OSIZWENI UTRECHT- STRAIGHT ACR LS DRIVE OR STRAIGHT, VIA RAILWAY | SIZAMOKUHLE PRIMARY, VIA FAMILY PACK STOR I REST ON THE RIGHT, ENTER P 1 SECTION (MTN ASOMETHING XM SECTION, VIA EYAKHO COMPL RIGHT AT EKHAMDUZE LIQUOR STORE L SECTION (IA VIRGINIA SUPERMARKET, VIA MADADENI LIGH AXI RANK VIA COMMUNITY CENTRE. AT ROBOT T OSS INGAGANE RIVER ROBOT TO THE NEXT ROB (STATION KARBOCHEM OFF-RAMP, TURN LEFT E INT INTO TOWN (ALLEN STREET) TURN LEFT AT | I ARIAL) BUHLEBOMSHADO SHOP, TURN LEFT EX GO STRAIGHT VIA EKUPHAKAMENI STORE, N VIA MADODA BUTCHERY AND CAFÉ IT TEXTILE INDUSTRIES, VIA BINDA BUILDING IURN RIGHT ENTER MAIN ROAD FROM SOT VIA KEYWAY MOTORS, RETURN RIGHT TO INTER N11 ABOUT 1 KILOMETER DRIVE TURN |
| 12.11 | FROM KWADAN PRIMARY SCHO VIA ISCOR HOS PROCEED STRA MASONDEZA. A CLINIC, TURN R SECTION 1 TAX | OL, PROCEED ACROSS THEKU RIVIA N FEL (INGQAYI HOSTEL) PROCEED STR IGHT TURN LEFT SHOPRITE CHECKEF LTERNAIVE ROUTE FROM KWAMDLAL (GHT AT ROAD INTERSECTION PROCE RANK VIA EKHUZANI, VIA EMBONGOL CEED STRAIGHT ENTER MAGISTRATE | MASONDEZA) TO MADADENI N ROAD D1335, VIA ZUKA TRUST FARM, TURN LE MASKRAAL PROCEED STRAIGHT, ENTER SECTION AIGHT TURN LEFT AT EMATSHENI AMHLOPHE, TI SE ENTER CHECKERS APPROVED TAXI RANK OFF DSE CORNER HOUSE PROCEED STRAIGHT VIA C ED STRAIGHT VIA KWASIBALI TURN LEFT AT MET WENI, VIA BP GARAGE, VIA IKHWEZI SECTION, VI AND WELFARE OFFICE PARKING AND LOAD / OF | N MADADENI, TURN RIGHT AT ISCOR HOSTEL, JRN RIGHT AT CORNER HOUSE KWAMDLALOSE F-LOAD AND RETURN WITH SAME ROUTE TO HECKERS SHOPPING CENTER, VIA SECTION 3 IHODIST CHURCH PROCEED STRAIGHT VIA A MADADENI POLICE STATION AT THE ROBOT |

| | | transport | GAZETTE |
|-------|---|---|--|
| | | Department: | LGKZNG46-2024-FEB |
| | | Transport Province of KwaZulu-Natal | REGION: ALL |
| 12.12 | 2202882202880 |)0057621 - MADADENI TO MADADENI (SIBHASHA I | |
| 12.12 | | | REET, TURN RIGHT AT VOORTREKKER STREET, TURN LEFT AT KIRKLAND STREET, |
| | AND TURN RIGH | IT AT ALLEN STREET. | |
| | ALTERNATIVE. | | |
| | HOSPITAL NEW VILLAGE RETUR INGAGANE ROA PROCEED STRA | CASTLE PRISON TURN RIGHT INTO ALLEN STREI RN SAME ROUTE ACROSS N11, LEFT INTO KILBAF ID, TURN LEFT TO KILBARCHEN GOLF CLUB RETI | IEET, TURN LEFT AT SUTHERLAND STREET, TURN LEFT AT HOSPITAL VIA PROVINCIAL ET, PROCEED TURN RIGHT INTONI LADYSMITH ROAD, TURN RIGHT TO INDIAN RCHEN VILLAGE, TURN LEFT AT 4TH AVENUE RETURN SAME ROUTE TURN LEFT INTO URN SAME ROUTE TURN LEFT, AT BUTHELEZI STREET VIA OLD POWERSTATION. TO INGAGANE CLUB INTO 3RD AVENUE AT INGAGANE TOWNSHIP OFFICE RETURN |
| | ALTERNATIVE. | | |
| | STREET, PROCI HOSPITAL STRE ROAD TO MADA PROCEED STRA APPROVED TAX | EED STRAIGHT TURN LEFT AT SUTHERLAND STE EET PROCEED STRAIGHT TURN RIGHT ALLEN ST DENI, OSIZWENI AND UTRECHT, TURN RIGHT KA AIGHT ENTER VEZIBUHLE SETTLEMENT (KNOWN &I RANK. ALTERNATIVE TO ROUTE 11TURN RIGHT | MINUS STREET, TURN LEFT AT VOORTREKKER STREET, TURN RIGHT AT KIRKLAND REET VIA PICK N PAY SHOPPING CENTER VIA TECHNIKON SA. TURN LEFT AT REET VIA ARBOR PARK SUBURB, TURN LEFT ENTER N11 TURN RIGHT INTO P483 RBOCHEM VIA KARBOCHEM PROCEED STRAIGHT VIA ROY POINT CEMETERY, AS EMPONGPONGWENI) RETURN WITH THE SAME ROUTE TO NEWCASTLE I TO BALLANGEIGCH AND RETURN AND TURN LEFT TO VEZIBUHLE. |
| 12.13 | FROM MADADE MUNICIPALITY (METHODIST CH AT KWAMABOY, CLINIC, AND PR ZENZELE SHOP LEFT AT AMAZU ENTERPRISE, T UTRECHT VIA (RESTAURANT A POST OFFICE ((VIA LONG HOMI DEPOT. ON THE VILAKAZI CORN | DFFICES. TURN RIGHT AT BP GARAGE PROCEED URCH. SECTIONS 1 PROCEED STRAIGHT AT FOU A. VIA EHASHINI STOP. VIA ST HOHN CHURCH, TI OCEED VIA MADADENI LIBRARY, VIA BEER WHOI PING CENTER, TURN RIGHT AND TURN LEFT VIA JLU HIGH SCHOOL, TURN RIGHT AT ROAD INTER: URN RIGHT AT MADADENI BREWERY VIA MOYON INE MILE STOP. VIA BLAUBOSCH AREA, TURN F DHUBIMFUNDO S. P. SCHOOL AND VIA XOLANI HI IND HLANGANANI SHOPPING CENTRE, PROCEED SIZWENI) AND S.A.P. STATION, TURN LEFT PR ES HOUSING, TURN RIGHT AT MATSHEKETSHENI THIRD ROAD FROM KHUZANI SHOPPING CENTRE FR HOUSE, VIA 5 STAR CENTRE AND FIRE STATI | OFFICE, MADADENI TOWNSHIP, TURN LEFT ENTER ROAD BETWEEN SECTION 2 AND STRAIGHT VIA IMBONGOLWENI CHURCH, VIA KHUZANI SHOPPING CENTRE VIA JR WAY STOP ON ROAD BETWEEN RIVERSIDE HOUSES AND SECTION 3 TURN RIGHT URN RIGHT AT CHECKERS SHOPPING CENTER VIA CLINIC SECTION 3, TURN RIGHT LESALE DEPORT, VIA MAZIBUYE TESTING STATION. PROCEED STRAIGHT, AT MADADENI HOSPITAL ROAD BETWEEN SECTION 6 AND SECTION 7, VIA MADDAD SHOPPING SECTION (ROAD BETWEEN SECTION 6 AND SECTION7), VIA MADDAD SHOPPING AUHLE TAXI RANK, TURN LEFT AT THE ROBOT ENTER ROAD TO OSIZWENI AND RIGHT AT EMPANGENI, TURN LEFT ENTER OSIZWENI TOWNSHIP (SOUTH), PROCEED GH SCHOOL, TURN RIGHT AT ROAD INTERSECTION VIA OSIZWENI BUSINESS ARE, VIA IOCEED STRAIGHT TO TOP TANK, TURN LEFT KWAMBHOKO (SAND SUPPLY DEPORT) ISECTION, VIA KWA BOB SHOPPING CENTRE, AND MASKOPHASINI, TURN LEFT AT RE, TURN RIGHT VIA KWAMAKHANYA SHOPPING CENTER, TURN RIGHT AT KWA ON OSIZWENI, AND TURN RIGHT AT T.V. LIQUOR STORE. PROCEED STRAIGHT VIA KE. EMPOMPINI RETURN SAME ROUTE TO MADADENI TOWNSHIP. |
| 12.14 | | 0057623 - NEWCASTLE TO NEWCASTLE (IMPOND | |
| | STREET, VIA PIO PROCEED VIA C CHEMSFORD R CHEMPSFORD I SAME ROAD R6 | CK N PAY SHOPPING CENTRE, PROCEED STRAIG CALTEX GARAGE (PETROL), VIA RICHVIEW CIVIC OAD, VIA FARMERS ASSOCIATION AUCTION SALI ROAD, PROCEED STRAIGHT. AT CHEMPSFORD D | RMINUS STREET, TURN LEFT AT GURTHERLAND STREET, TURN RIGHT AT SCOTTS HIT VIA CAPRICORNA HOTEL, ENTER BOUNDARY STREET AT LENOXTON TOWNSHIP, HALL, VIA BABS SCRAP YARD, VIA NCANDU COMBINED SCHOOL, TURN LEFT AT E, TURN RIGHT TO ROAD D502 TO EXUSENI YOUTH DEVELOPMENT CENTRE, ENTER MM, TURN RIGHT INTO ROAD R621 TO BAHLOKAZI HIGH SCHOOL. RETURN WITH THE ER WORKS. RETURN WITH THE SAME ROUTE FROM GIJIMA SCHOOL R621, TURN TO NEWCASTLE APPROVED TAXI RANK. |
| 12.15 | 2202BR2100F50 | 0057624 - MADADENI TO NEWCASTLE | |
| | RIGHT ENGULU LEFT AT LOKOT INTERSECTION, AT EVETHU MOO CENTRE ENTEF CRIPPLE CENTT MAGISTRATES MATUKUSA NEV EMABHODINI PP VIA KADBRO VE PROCEED STRA TURN LEFT AT F | BENI OR KUSAKUSA ENTER M-SECTION 7, VIA EY HWAYO BRICK & TILE SUPPLY, TURN RIGHT AT E ENTER ROAD BETWEEN SECTION 7 (LO AND SE TORS SPARES. PROCEED STRAIGHT ON ROAD B ROAD BETWEEN SECTION 5 MADADENI HOSPIT RE, VIA CIRCUIT OFFICE, VIA AMAJUBA TECHNOL OFFICE, VIA MADADENI POLICE STATION PROCE V SETTLEMENT, TURN RIGHT KEYWAY ROBOT E ROCEED STRAIGHT VIA ENGINE GARAGE, PROCE HICLE TESTING ENTER HARDWICK STREET, TUF MGHT, TURN LEFT KINGS HOTEL ENTER HARDIN | KHULU SUPERMARKET, TURN LEFT AT THE CORNER PROCEED STRAIGHT, TURN /AKHO SHOPPING COMPLEX PROCEED STRAIGHT VIA EKHAMDUZE STORE, TURN SHAMDUZELIQUOR STORE ENTER L SECTION PROCEED, STRAIGHT TURN RIGHT, AT CTION 6, TURN LEFT PROCEED STRAIGHT, VIA AMAZULU HIGH SCHOOL, TURN LEFT //////////////////////////////////// |
| 12.16 | FROM NEWCAS ACROSS TERMI PROCEED STRA TURN LEFT AT (| NUS STREET, INTO VOORTREKKER STREET, TU AIGHT VIA ARBOR PARK SUBURBS, TURN LEFT E CAVERN ROBOT TO (PICK UP POINT) SECTION 6 | D 6 TO VRYHEID FROM NEWCASTLE TAXI RANK IN NEWCASTLE PROCEED STRAIGHT 78 LEFT AT KIRKLAND STREET, TURN RIGHT AT ALLAN STREET (MAIN STREET) NTER N11 ROAD PROCEED STRAIGHT, TURN RIGHT INTO P483 PROCEED STRAIGHT RETURN THE SAME ROAD TO CAVERN ROBOT, TURN LEFT AT ROBOT, ENTER P483 IOAD INTERSECTION ENTER R34 ROAD PROCEED. |
| 12.17 | FROM NEWCAS | N11, TURN LEFT TO HELPMEKKAR, TURN TO PE | DRTREKKER, TURN LEFT TO KIRKLAND STREET, TURN RIGHT ENTER ALLEN STREET, TERS ROAD, TURN RIGHT TO COLENSE ROAD, TURN LEFT TO R103, ENTER IPPROVED ESTCOURT TAXI RANK. RETURN WITH THE SAME ROUTE TO NEWCASTLE. |
| 12.18 | FROM NEWCAS | 0057627 - NEWCASTLE TO LADYSMITH. TLE APPROVED TAXI RANK PROCEED ACROSS T ITER ALLEN STREET, TURN RIGHT TO N11 JOIN (E ROUTE TO NEWCASTLE. | TERMINUS STREET ENTER VOORTREKKER STREET TURN LEFT AT KIRKLAND STREET, CRAWCHAW STREET, TURN LEFT ENTER LADYSMITH APPROVED TAXI RANK RETURN |
| 12.19 | FROM NEWCAS STREET, TURN INDUSTRIAL, TU | RIGHT ENTER ALLEN STREET, TURN LEFT TO N1 | TERMINUS STREET, ENTER VOORTREKKER STREET, TURN LEFT TO KIRKLAND 1, TURN LEFT TO HELPMEKKAR ROAD, TURN RIGHT TO PETERS ROAD THROUGH N3, TURN LEFT TO CHURCH STREET, TURN LEFT TO EAST STREET ENTER 5 SAME ROUTE TO NEWCASTLE. |

| | | transport | GAZETTE |
|-------|---|--|---|
| | | Department: | LGKZNG46-2024-FEB |
| | | Transport | BEGION: ALL |
| | Static Long | Province of KwaZulu-Natal | NEGION. ALL |
| 12.20 | FROM NEWCAS KIRKLAND STRE PETERS ROAD, | ET, TURN RIGHT ENTER ALLEN STREET P TURN RIGHT TO COLENSO ROAD, TURN LI GHT TO MNGENI ROAD ENTER APPROVED | ROSS TERMINUS STREET, TURN RIGHT AT VOORTREKKER STREET, TURN LEFT INTO ROCEED STRAIGHT, TURN RIGHT TO N11, TURN LEFT TO HELPMEKKAR, TURN RIGHT TO EFT TO R103, TURN LEFT TO N3, TURN LEFT TO ALICE STREET, TURN LEFT TO ALBERT DURBAN TAXI RANK CORNER OF UMNGENI ROAD AND OSBORN ROAD. RETURN WITH THE |
| 12.21 | FROM MADADE | 0057631 - MADADENI TO ALL SECTIONS NI SHOPRITE SHOPPING CENTRE TO ALL S PRITE SHOPPING CENTRE. | SECTIONS WITHIN MADADENI TOWNSHIP. PICK AND DROP TO AND FROM AND TURN TO |
| 12.22 | FROM TAXI RAI STREET, PROCI TURN RIGHT IN STRAIGHT VIA A | EED STRAIGHT TURN RIGHT AT DRAKENSE FO AMETHYST ROAD PROCEED STRAIGHT | VCASTLE TOWNLANDS VOORTREKKER STREET TURN LEFT INTO KIRKLAND STREET, TURN LEFT INTO ALLEN JURG DRIVE PROCEED STRAIGHT, VIA MONTE VISTA, TURN LEFT INTO AQUAMARINE DRIVE, TURN RIGHT AT DRAKENSBURG DRIVE, TURN LEFT INTO VICTORIA ROAD PROCEED ENTRE, TURN RIGHT AT ROBOT INTO ALLEN STREET PICK AND DROP TO AND FROM. |
| 12.23 | FROM APPROVI KIRKLAND STRE INTO P483 ROAI BLOOD RIVER F | EET, TURN RIGHT AT ALLEN STREET PROC D VIA OSIZWENI TO UTRECHT, TURN RIGH ROCEED STRAIGHT ACROSS R33 ROAD E | TRAIGHT ACROSS TERMINUS STREET INTO VOORTREKKER STREET, TURN LEFT AT IEED STRAIGHT, VIA ARBOR PARK SUBURB. TURN LEFT ENTER N11 ROAD, TURN RIGHT T AT UTRECHT ROAD INTERSECTION ENTER ROAD R34 ROAD. PROCEED STRAIGHT AT NTER P54 ROAD TO NOUTHU, TURN LEFT AT KWAGRACE SHOPPING CENTRE PROCEED O MONDLO TAXI RANK. RETURN SAME ROUTE TO NEWCASTLE. |
| 12.24 | FROM APPROVI KIRKLAND STRE RIGHT INTO P48 | EET, TURN RIGHT AT ALLEN STREET PROC 13 ROAD VIA OSIZWENI ROAD TO UTRECH R CROSSROAD PROCEED ACROSS R33 R(| TRAIGHT ACROSS TERMINUS STREET INTO VOORTREKKER STREET, TURN LEFT AT IEED STRAIGHT, VIA ARBOR PARK SUBURB, TURN LEFT ENTER N11 ROAD THEN TURN I, TURN RIGHT AT UTRECHT ROAD INTERSECTION ENTER R34 ROAD. PROCEED STRAIGHT DAD ENTER P54 ROAD TO NQUTHU APPROVED TAXI RANK DESTINATION, RETURN SAME |
| 12.25 | FROM NEWCAS KIRKLAND STRE STRAIGHT, TUR STRAIGHT, TUR PROCEED STRA | EET, TURN RIGHT AT ALLEN STREET PROC N RIGHT INTO P483 VIA OSIZWENI TO UTR N LEFT AT BLOOD RIVER ENTER R33 ROAI | URG OSS TERMINUS STREET INTO VOORTREKKER STREET PROCEED STRAIGHT, TURN LEFT AT EED STRAIGHT VIA ARBOR PARK SUBURB, TURN LEFT ENTER N11 ROAD PROCEED ECHT, TURN RIGHT AT UTRECHT ROAD INTERSECTION ENTER R34 ROAD PROCEED D AND R34 PROCEED STRAIGHT TO VRYHEID, TURN LEFT AT STILWATER BP GARAGE BURG TURN RIGHT AT KRUGER STREET PROCEED STRAIGHT ENTER PAULPIETERSBURG |
| 12.26 | STRAIGHT, TUR N11 ROAD PROC ROAD PROCEEL BP GARAGE PR | N LEFT AT KIRKLAND STREET, TURN RIGH CEED STRAIGHT, TURN RIGHT INTO P483 \ O STRAIGHT, TURN LEFT AT BLOOD RIVER | PROCEED STRAIGHT ACROSS TERMINUS STREET INTO VOORTREKKER STREET PROCEED IT AT ALLEN STREET PROCEED STRAIGHT VIA ARBOR PARK SUBURB, TURN LEFT ENTER I/A OSIZWENT TO UTRECHT, TURN RIGHT AT UTRECHT ROAD INTERSECTION ENTER R34 ENTER R33 ROAD AND R34 PROCEED STRAIGHT TO VRYHEID, TURN LEFT AT STILWATER AULPIETERSBURG TURN RIGHT AT KRUGER STREET PROCEED STRAIGHT ENTER D NEWCASTLE. |
| 12.27 | MADADENI TO S FROM MADADE UTRECHT, TURI RIVER ENTER R STRAIGHT VIA E ENTER R618 RC | N RIGHT AT UTRECHT ROAD INTERSECTIO 33 AND R34 TO VRYHEID PROCEED STRAI BHEKUZULU TOWNSHIP ENTER R69 ROAD | VAN FARM ROBOT, TURN LEFT ROAD INTERSECTION ENTER P483 ROAD, VIA OSIZWENI TO N ENTER R34 ROAD PROCEED STRAIGHT VIA NHLAZADELO SCHOOL, TURN LEFT AT BLOOD GHT AT CROSS ROADS BEFORE REACHING VRYHEID ON REACHING R34 ROAD PROCEED LOUWSBURG, PROCEED STRAIGHT VIA DRIEFONTEIN, VIA CORONATION, TURN RIGHT OSPITAL TO NONGOMA TOWN PROCEED STRAIGHT ENTER NONGOMA TAXI RANK, RETURN |
| 12.28 | FROM MADADE VOORTREKKER LEFT INTO N11 INTERSECTION BP GARAGE ON STRAIGHT VIA M | STREET, TURN LEFT AT KIRKLAND STREE ROAD PROCEED STRAIGHT TURN RIGHT T ENTER R34 ROAD PROCEED STRAIGHT TU ROAD TO VRYHEID, TURN RIGHT AT CRO IELMOTH, TURN LEFT AT ENKWALINI NDU | K. FROM NEWCASTLE TAXI RANK PROCEED ACROSS TERMINUS STREET INTO ET, TURN RIGHT AT ALLEN STREET PROCEED STRAIGHT VIA ARBOR PARK SUBURB, TURN O P483 ROAD VIA BLAAUBOSCH OSIZWENI TO UTRECHT, TURN RIGHT AT UTRECHT ROAD JRN LEFT AT BLOODRIVER ENTER R33 ROAD AND R34 PROCEED STRAIGHT VIA STILWATER SS ROADS BEFORE ENTERING VRYHEID PROCEED ON R34 ROAD VIA VRYHEID PROCEED NDULU AREA PROCEED STRAIGHT ON R34 ENTER EMPANGENI MAIN ROAD TURN RIGHT AT IGENI, RETURN SAME ROUTE TO MADADENI SECTION 6 NEWCASTLE. |
| 12.29 | FROM NEWCAS (MAIN STREET) OSIZWENI, UTR INTERSECTION PROCEED ON R | PROCEED STRAIGHT TO ARBOR PARK SU ECHT TURN RIGHT AT UTRECHT ROAD INT ENTER R33 AND R34 PROCEED STRAIGHT 34 TO BHEKZULU TOWNSHIP ENTER R69 F | DSS TERMINUS STREET TURN LEFT AT KIRKLAND STREET TURN RIGHT AT ALLEN STREET BURB TURN LEFT ENTER N11 ROAD, PROCEED STRAIGHT TURN RIGHT INTO R483 TO ERSECTION ENTER R34 ROAD PROCEED STRAIGHT TURN LEFT AT BLOODRIVER ROAD TO STILWATER BP GARAGE TURN RIGHT AT CROSS ROAD BEFORE REACHING VRYHEID ROAD TO LOUWSBURG TURN LEFT AT ROAD INTERSECTION ENTER R66 ROAD TO MAGUDU, PONGOLA TAXI RANK RETURN SAME ROUTE TO NEWCASTLE. |
| 12.30 | | 0057656 - NEWCASTLE TO FRANKFORT | |
| | AND TURN LEFT | TO ROAD R34 TURN RIGHT TO R103 AND | STREET AND TURN LEFT TO 34 KIRKLAND STREET AND TURN LEFT TO 31 ALLEN STREET TURN LEFT TO R34 ENTER WITH BACK STREET FRANKFORT WITH RIGHT AND TURN RIGHT I FRANKFORT AND RETURN USING THE SAME ROUTE. |
| 12.31 | | 0057663 - NEWCASTLE TO UTRECHT | |
| | | | EET TURN LEFT TO 34 KIRKLAND STREET AND TURN LEFT TO 31 ALLEN STREET AND TURN AND TURN LEFT TO UTRECHT INTO APPROVED TAXI RANK AND RETURN BACK USING THE |
| 12.32 | | 0057664 - NEWCASTLE TO DUNDEE. | |
| | STREET, TURN | RIGHT ENTER ALLEN STREET, PROCEED 1 IUTTERNSPRUT TURN LEFT TO DUNDEE E | ROSS TERMINUS STREET, ENTER VOORTREKKER STREET TURN LEFT TO KIRKLAND URN LEFT TO N11 PROCEED STRAIGHT TURN LEFT TO R621 VIA NDH ENTER PROCEED NTER LANDMAN STREET TURN LEFT ENTER DUNDEE APPROVED TAXI RANK RETURN WITH |

| | | transport Department: Transport Province of KwaZulu-Natal | | GAZETTE LGKZNG46-2024-FEB REGION: ALL |
|------|--|--|---|--|
| 1) | Application Num | hber: APP0170093 | • | Gazette Number: LGKZNG46-2024-FEB |
| 3) | Applicant: SB SI ID NO. 58042007 | BIYA | 2) 4) | Applicant Address: AA 1179 THUTHKA ROAD UMLAZI CC 4031 |
| 5) | Existing Licence ID NO. 59121356 | e Holder: AM SIBIYA 999081 | 6) | Existing Licence Holder Address: M123 MGOBHOZI AREA UMGABABA AMANZIMTOTI 4155 |
| 7) | Type of applicat | ion: DECEASED TRANSFER | 8) | Operating Licence Number: LGKZN1103001157 |
| 9) | Vehicle Type: M | INIBUS | 10) | 1 X 15 (SEATED) + 0 (STANDING) |
| 11) | Region: NINGIZI | MU 1 | | |
| 12.1 | FROM MAGABHE RIGHT P97 PICK ALBERT LUTHUI N2 FREEWAY, TI TURN LEFT M4 II ALTERNATIVE R FROM MAGABHE STATION, TURN RIGHT ADAMS R /KINGSWAYO, R ISIPHINGO RAN SOUTH RIGHT S | AND DROP, TURN LEFT R102 AT EMAKETHE EBOMVI J FREEWAY STRAIGHT TO BROOK STREET. RANK 68 JRN M4 INKOSI ALBERT LUTHULI TO BROOK STRRET NKOSI ALBERT LUTHULI FREEWAY STRAIGHT TO BR OUTE. ENI TAXI RANK RIGHT SIDIYA HIGHWAY PICK AND DR LEFT R102 DROP TURN, LEFT P97 DROP, TURN RIGH OAD AMANZIMTOTI, TURN RIGHT R102 KINGSWAY R IOAD STRAIGHT TO PROSPECTON ROAD BECOMING C. BACK TO N2 NORTHBOUND, TURN LEFT TO M4', INT OUTH COAST ROAD, TURN LEFT TO, RIGHT M5'SARN | U, DROP ONLY. PROCEED WIT RANK68: FROI OOK STREET R OOK STREET R OOK, TURN RIGH TP197 PICK AN OAD, TURN RA (R102, TURN LE (OSI ALBERT LI UA ROAD BECC | IE TOWNSHIP TURN LEFT P197 PICK AND DROP. TURN FIRST TURN LEFT P578 DROP, TURN RIGHT N2 (128), LEFT M4 INKOSI IFH R102 DROP TO WINKLESPRUIT, TURN LEFT R603, TURN RIGHT M P197, RIGHT TURN P578 DROP ONLY, TURN LEFT TO N2 (128), JANK 68. HT P197 PICK AND DROP, TURN LEFT D300 TO IFRACOM RAILWAY ND DROP, RIGHT P578 OR R603 DROP LEFT N2 FREEWAY, TURN DUND AT AMANZIMTOTII RAILWAY STATION, PROCEED WITH R102 IFT OLD MAIN R0AD, RIGHT INWABI R0AD, LEFT THOMAS LANE- UTHUL, LEFT HIMALAYAS R0AD DROP OUT ONLY, TURN RIGHT MING UMBILO R0AD, TURN RIGHT GALE STREET, TURN RIGHT |
| 12.2 | 2206SV2209WC0 THE ROUTES AF ROAD, LEFT JEF JOYNER ROAD, | FELS ROAD, RIGHT OLD MAIN ROAD, LEFT INWABI R | TINATION. ON N OAD, LEFT THC 'URN LEFT OLD | N2 NORTHBOUND, TURN LEFT JOYNER ROAD BECOMING JEFFELS MAS LANE TO THE RANK. OR N2 NORTHBOUND, RURN RIGHT MAIN ROAD, TURN RIGHT INWABI ROAD, ROAD, TURN LEFT |
| 12.3 | FROM MAGABHE | 0055024 - MAGABHENI TO UMKOMAAS ENI TAXI RANK, TURN LEFT SIDIYA HIGHWAY, TURN F I, RANK AT UMKOMAAS RAILWAY STATION AND RETU | | RN LEFT P541, TURN LEFT PP78 SHERPSTONE ROAD AND ME ROUTE. |

| | | transport Department: Transport Province of KwaZulu-Natal | | GAZETTE LGKZNG46-2024-FEB REGION: ALL |
|------|--|--|---|---|
| 1) | Application Nun | nber: APP0170100 | 2) | Gazette Number: LGKZNG46-2024-FEB |
| 3) | Applicant: SB S ID NO. 58042007 Association: TH | | 4) | Applicant Address: AA 1179 THUTHKA ROAD UMLAZI CC 4031 |
| 5) | Existing Licence ID NO. 59121356 | e Holder: AM SIBIYA 99081 | 6) | Existing Licence Holder Address: M123 MGOBHOZI AREA UMGABABA AMANZIMTOTI 4155 |
| 7) | Type of applicat | ion: RENEWAL AND DECEASED TRANSFER | 8) | Operating Licence Number: LGKZN1103000062 |
| 9) | Vehicle Type: M | | 10) | 1 X 15 (SEATED) + 0 (STANDING) |
| 11) | Region: NINGIZI | MU 1 | | |
| 12.1 | FROM MAGABHE RIGHT P97 PICK ALBERT LUTHUL N2 FREEWAY, T | AND DROP, TURN LEFT R102 AT EMAKETHE EBOMVU, DI LI FREEWAY STRAIGHT TO BROOK STREET. RANK 68. PR | ROP ONLY OCEED WI NK68. FRO | IE TOWNSHIP TURN LEFT P197 PICK AND DROP. TURN FIRST TURN LEFT P578 DROP, TURN RIGHT N2 (128), LEFT M4 INKOSI TH R102 DROP TO WINKLESPRUIT, TURN LEFT R603, TURN RIGHT M P197, RIGHT TURN P578 DROP ONLY, TURN LEFT TO N2 (128), IANK 68. |
| | STATION, TURN RIGHT ADAMS R /KINGSWAYO, F ISIPHINGO RANI SOUTH RIGHT S | ENI TAXI RANK RIGHT SIDIYA HIGHWAY PICK AND DROP, LEFT R102 DROP TURN, LEFT P97 DROP, TURN RIGHT P IOAD AMANZIMTOTI, TURN RIGHT R102 KINGSWAY ROAD IOAD STRAIGHT TO PROSPECTON ROAD BECOMING R10 K. BACK TO N2 NORTHBOUND, TURN LEFT TO M4/ INKOSI | 197 PICK AI 9, TURN AR 12, TURN LE 1 ALBERT L ROAD BECC | HT P197 PICK AND DROP, TURN LEFT D300 TO IFRACOM RAILWAY ND DROP, RIGHT P578 OR R603 DROP LEFT N2 FREEWAY, TURN OUND AT AMANZIMTOTII RAILWAY STATION, PROCEED WITH R102 EFT OLD MAIN ROAD, RIGHT INWABI ROAD, LEFT THOMAS LANE- UTHUL, LEFT HIMALAYAS ROAD DROP OUT ONLY, TURN RIGHT OMING UMBILO ROAD, TURN RIGHT GALE STREET, TURN RIGHT |
| 12.2 | THE ROUTES AF ROAD, LEFT JEF JOYNER ROAD, | FELS ROAD, RIGHT OLD MAIN ROAD, LEFT INWABI ROAD | , LEFT THO | N2 NORTHBOUND, TURN LEFT JOYNER ROAD BECOMING JEFFELS DMAS LANE TO THE RANK. OR N2 NORTHBOUND, RURN RIGHT D MAIN ROAD, TURN RIGHT INWABI ROAD, ROAD, TURN LEFT |
| 12.3 | FROM MAGABHE | 10055024 - MAGABHENI TO UMKOMAAS ENI TAXI RANK, TURN LEFT SIDIYA HIGHWAY, TURN RIGH), RANK AT UMKOMAAS RAILWAY STATION AND RETURN | | IRN LEFT P541, TURN LEFT PP78 SHERPSTONE ROAD AND ME ROUTE. |

| | transport Department: Transport | | GAZETTE LGKZNG46-2024-FEB | | |
|-----------|--|---|---|--|--|
| | Province of KwaZulu-Natal | | REGION: ALL | | |
| 1) | Application Number: APP0169413 | 2) | Gazette Number: LGKZNG46-2024-FEB | | |
| 3) | Applicant: KP LUTHULI ID NO. 8811110548080 Association: NDWEDWE & DISTRICT TAXI OWNERS ASSOC. | 4) | Applicant Address: P O BOX 1187 EMPANGENI 3880 | | |
| 5) | Existing Licence Holder: KW DLADLA ID NO. 5304235745081 | 6) | Existing Licence Holder Address: PO BOX 37801 ESIKHAWINI 3887 | | |
| 7) | Type of application: RENEWAL AND DECEASED TRANSFER | 8) | Operating Licence Number: LGKZN1403002114 | | |
| 9) 11) | Vehicle Type: MINIBUS Region: GREATER NORTH | 10) | 1 X 15 (SEATED) + 0 (STANDING) | | |
| 12.1 | 2206LS21004R00048938 - TRANSIT RANK (1.1 -1.14) AT MTSHEBHEI FROM ANY OF THE ABOVE POINTS OF ORIGIN (1.1 TO 1.14) TO RO HIGHWAY)-2: I INTO NORTH COAST ROAD (R102), PASS CANNAUG WARWICKAVENUE, LEFT INTO ETNA LANE AND PROCEED TO RAN BRIDGE, INTO UMNGENI ROAD, RIGHT INTO SOLDIERS' WAY, RIGH 850F FIELD STREET.2:3 INTO NORTH COAST (R102), PASS CANNAU STREET, RIGHT INTO FIELD STREET, PROCEED TO RANK 85 ON FI RIGHT INTO WARWICK AVENUE, LEFT INTO ETNA LANE AND PROC | AD P100, RIGHT II HT BRIDGE, INTO IK NO. 420 IN ETN HT INTO QUEEN S JUGHT BRIDGE, IN IELD STREET, CO | NTO M27, LEFT INTO MR93/M25, ALONG M25 (KWAMASHU UMGENI ROAD, RIGHT INTO LEOPOLD STREET, RIGHT INTO A LANE.2.2 INTO NORTH COAST ROAD (R102), PASS CANNAUGHT TREET, RIGHT INTO FIELD STREET AND PROCEED TO RANK NO. ITO UMNGENI ROAD, INTO SOLDIERS' WAY, RIGHT INTO QUEEN NTINUE ALONG FIELD STREET, LEFT INTO LEOPOLD STREET, | | |
| 12.2 | 2 21004R2206LS00048939 - TRANSIT RANK (1.1 -1.14) AT MTSHEBHENI & MANYASENI TO DURBAN FROM MTSHEBHENI OR MANYASENI TRANSIT RANKS, TO ROAD P100,RIGHT INTO M27, LEFT INTO MR93/M25, (KWAMASHU HIGHWAY),ALONG M25, LEFT INTO INDUSTRIAL PARK ROAD/BESTER'S OFF RAMP, DROPPING OFF PASSENGERS, PROCEED TO JOIN M25, ALONGM25, LEFT INTO MALANDEL ROAD OFF-RAMP TO DROP OFF PASSENGERS, PROCEED TO JOIN M25, ALONG M25, RIGHT INTO THEN2, ALONG EH N2, LEFT INTO MAN ON-RAMP TO THE N3, PROCEED TO JOIN THE N3, ALONG EH N3, INTO OLD DUTCH ROAD, INTO ALICE STREET, RIGHT INTO MARKET ROAD, RIGHT INTO LEOPOLD STREET, RIGHT INTO WARWICK AVENUE, LEFT INTO ETNA LANE AND PROCEED TO RANK NO. 420 ON ETNA LANE. 3.2 ALICE STREET, RIGHT INTO SOLDIERS' WAY, RIGHT INTO QUEEN STREET, RIGHT INTO FIELD STREET, AND PROCEED TO RANK 85 ON FIELD STREET. CONDITIONS: ON FORWARD JOURNEY, PASSENGERS TO BE PICKED UP AND DROPPED OFF FROM THE POINT OF ORIGIN AND ALONG P100 UNTIL HILOLOHHOLO IS REACHED, THEREAFTER ONLY SETTING DOWN OF PASSENGERS ALONG THE REMAINDER OF THE ROUTE, (M27, M25 R102) UNTIL REACHING THE | | | | |
| 12.3 | DESTINATION RANK ON THE RETURN TRIP NO PASSENGERS MAY BE SET DOWN UNTIL REACHING HHLOLOHHOLO. 2206LS2206LS00048937 - 1. FROM NDWENDWE AND DISTRICT TO EMTSHEBHENI (INANDA SAP) AND RETURN TO DURBAN 1.1 ENYONI: FROM ENYONI DIG13 TO JUNCTION OF P100, P100 TO MTSHEBHENI AND RETURN 1.2 EZIMPONDWENI: ROAD P716 JUNCTION OF P100, P100 TO MTSHEBHENI AND RETURN 1.3 GAWULA: ROAD P716 JUNCTION OF DITSHEBHENI AND RETURN 1.4 KWAGQGAMSILIL: FROM KWAGOQO D869 TO EZIMPONDWENI ON ROAD P716 TO P100, A LONG ROAD P100 TO MTSHEBHENI AND RETURN 1.5 KWASEME: FROM KWASEME, ROAD D1608 TO ROAD P100, A LONG ROAD P100 TO MTSHEBHENI AND RETURN 1.6 MZINYATHI: FROM KWASEME, ROAD D1608 TO ROAD P100, A LONG ROAD P100 TO MTSHEBHENI AND RETURN 1.7 MAKHULUSENI: FROM KWASEME, ROAD D1608 TO ROAD P100, A LONG ROAD P100 TO MTSHEBHENI AND RETURN 1.7 MAKHULUSENI: FROM MAKHULUSENI, UNNAMED ROAD, OR, D1514 TO MKHUZE TO ROAD P101 TO MTSHEBHENI AND RETURN 1.8 MANTOBELO: FROM MAKHULUSENI, UNNAMED ROAD, OR, D1514 TO MKHUZE TO ROAD P100 TO MTSHEBHENI AND RETURN 1.9 MEME: FROM MEME, UNKNOWN ROAD BECOMING ROAD P1510, A LONG P1510 PASS TAFAMASI TO ITS JUNCTION WITH ROAD P100, ALONG P100 TO MTSHEBHENI AND RETURN 1.9 MEME: FROM MEME, UNKNOWN ROAD BECOMING ROAD P1510, ALONG P1510 PASS TAFAMASI TO ITS JUNCTION WITH ROAD P100, ALONG P100 TO MTSHEBHENI AND RETURN 1.10 NDWENDWE: FROM NJOBOWEN, ROAD P151 TO ITS JUNCTION WITH ROAD P100, ALONG P100 TO MTSHEBHENI AND RETURN 1.110 NDWENDWE: FROM NJOBOWEN, ROAD P150, DROAD P100, ALONG P100 TO MTSHEBHENI AND RETURN 1.110 NDWENDWE: FROM NJOBOYINYE ON ROAD P102, BECOMING ROAD P100, ALONG P100 TO MTSHEBHENI AND RETURN 1.12 NJOBOYINYE: FROM NJOBOYINYE ON ROAD P102, BECOMING ROAD P100, NTO ROAD D1604, BECOMING ROAD D1510, TAFAMASI, BECOMING ROAD P100, A LONG ROAD P100 TO MTSHEBHENI AND RETURN 1.13 SIMAMANE: FROM NJOBOYINYE ON ROAD P102, BECOMING ROAD D100, NTO ROAD D1604, BECOMING ROAD D1510, TAFAMASI, BECOMING ROAD P100, A LONG ROAD P100 TO MTSHEBHENI AND RETURN 1.13 SIMAMANE: FROM NJOBOYINYE ON ROAD P102, BECOM | | | | |
| 12.4 | 1.14 KHUSANEA3827 IS FROM D870 TO KHUSANE AND THEN JOINI 2206LS2206LS00048940 - DURBAN TO MTSHEBHENI AND MANYAS | | | | |
| | 4.1 FROM RANK 85 FIELD STREET, INTO ALBERT STREET, UMGEN RIGHT INTO M27 PASS EMTSHEBHENI POLICE STATION, LEFT INTO | I ROAD, INTO NO O ROAD P100 ANI | RTH COAST ROAD, INTO KWAMASHU HIGHWAY 9M25), INTO MR93, D PROCEED TO ANY OF DESTINATION POINTS (1.1 TO 1.14) ABOVE. | | |
| | 4.2 FROM RANK 85 ON FIELD STREET, LEFT INTO LEOPOLD STREE SPAGHETTI JUNCTION, INTO THE N2, ALONG THE N2, INTO M27, P DESTINATION POINTS (1.1 TO 1.14) ABOVE. | | | | |
| | CONDITIONS 1: ON RETURN JOURNEY NO PASSENGERS TO BE SET DOWN ALOW THE ROUTE (R102, M25, M27, P100) UNTIL REACHING HHOLOHHOL CONDITIONS 2: 1. PASSENGERS MAY BE PICKED UP AND/OR SET DOWN ONLY AT 2. ON THE IN BOUND TRIP DURBAN, NO PASSENGERS MAY BE PIC | LO) ' DESIGNATED TA | XI RANK OR TAXI STOP, WHICH SHALL EXCLUDE BUS STOPS. | | |
| | OR FIELD STREET TAXI RANK. 3. ON THE RETURN TRIP TO NDWEDWE, NO PASSENGERS MAY BI 4. ENTRY OR RANKING ON PRIVATE PROPERTY IS NOT PERMITTE SUPPLIED ON THE BOARD. | | IL REACHING HHOLOHHOLO. I'TEN PERMISSION ON THE LANDLORD, A COPY OF WHICH MUST BE | | |
| | WITHOUT HAVING ENTERED INTO AN AGREEEMENT WITH OTHE OF ACT 22 OF 2000, THE PICKING UP OR SETTING DOWN OF PASS MUST BE SUPPLIED TO THE BOARD. | | | | |
| | | | BE ACCOMODATED IN THE DEMARCATED AREA MAY OCCUPY THE | | |



12.5

transport Department: Transport Province of KwaZulu-Natal GAZETTE LGKZNG46-2024-FEB

REGION: ALL

2206OA21004R00050073 - EMTSHEBHENI TO DURBAN METRO 2. FROM TRANSIT RANK (1.1 TO 1.14) AT MTSHEBHENI AND MANYASENI TO DURBAN (FORWARD JOURNEY) FROM ANY OF THE ABOVE POINTS OF ORIGIN (1.1 TO 1.14), TO ROAD P100, RIGHT INTO M27, LEFT INTO MR93/M25, ALONG M25 (KWA MASHUA

FROM ANY OF THE ABOVE POINTS OF ORIGIN (1.1 TO 1.14), TO HUAD P100, HIGHT INTO M27, LEFT INTO MH93/M23, ALUNG M25 (NWA MASHUA HIGHWAY) -2.1. INTO NORTH COAST ROAD (R102), PASS CANNAUGHT BRIDGE, INTO UMGENI ROAD, RIGHT INTO LEOPOLD STREET, RIGHT INTO WARWICK AVENUE, LEFT INTO ETNA LANE AND PROCEED TO RANK NO. 420 IN ETNA LANE. 2.2. INTO NORTH COAST ROAD (R102), PASS CANNAUGHT BRIDGE, INTO UMGENI ROAD, RIGHT INTO SOLDIERS' WAY, RIGHT INTO QUEEN STREET, RIGHT INTO FIELD STREET AND PROCEED TO RANK NO. 85 ON FIELD STREET. 2.3. INTO NORTH COAST (R102), PASS CANNAUGHT BRIDGE, INTO UMGENI ROAD, INTO SOLDIERS' WAY, RIGHT INTO QUEEN STREET, RIGHT IN FIELD STREET, PROCEED TO RANK 85 ON FIELD STREET, CONTINUE ALONG FIELD STREET, LEFT INTO LEOPOLD STREET, RIGHT INTO WARWICK AVENUE, LEFT INTO ETNA LANE AND PROCEED TO RANK NO. 420 ON ETNA LANE.

| 1 | | transport | | GAZETTE | | |
|---|-----------------------------------|--|------------------|---|--|--|
| 2 | | Department: | | - | | |
| 2 | | Transport | | LGKZNG46-2024-FEB | | |
| | State State | Province of KwaZulu-Natal | | REGION: ALL | | |
| 1) | Application Nur | nber: APP0170124 | 2) | Gazette Number: LGKZNG46-2024-FEB | | |
| 3) | Applicant: ME M ID NO. 7212055 | | 4) | Applicant Address: 76 FEILDEN | | |
| | | CHMOND TAXI OWNERS ASSOCIATIONS | | LOT439 RICHMOND RICHMOND | | |
| 5) | Existing Licenc | e Holder: NOT APPLICABLE | 6) | 3780 Existing Licence Holder Address: | | |
| -, | ID NO. NOT APP | PLICABLE | -, | NOT APPLICABLE | | |
| 7) | Type of application | tion: NEW OPERATING LICENCE | 8) | Operating Licence Number: NOTAVAILABLE | | |
| 9) | Vehicle Type: M | | 10) | 1 X 15 (SEATED) + 0 (STANDING) | | |
| 11) 12.1 | Region: UMGUN | 051082 - RICHMOND TO DURBAN | | | | |
| 12.1 | INBOUND: | USTUGZ - NICHMOND TO DUNDAN | | | | |
| | | ND RANK NO. 2, NELSON STREET (KPX0023), CHILLE | EY STREET, DURE | BAN ROAD, MR5, P338,N3 | | |
| | ALTERNATIVE F | OUTE: NELSON STREET, CHILLEY STREET, SHEPT | SONE STREET, M | IR5, P338, M13,OLD MIAN ROAD, CROMPTON ROAD, M13, N3. | | |
| | DURBAN TO RIC | CHMOND OUTBOUND: FROM DURBAN, N3, P338 ,MF | R5 ,DURBAN ROAI | D, CHILLEY STREET, NELSON STREET. | | |
| | RESTRICTIONS | ONLY DROPPING-OFF OF PASSENGERS IS PERMI | ITTED IN PINETON | VN, PICKING-UP OF PASSENGERS IS NOT PERMITTED. | | |
| 12.2 | | 0144132 - RICHMOND TO IXOPO. | | | | |
| | | ND RANK NO2-NELSON (KPX0023) ROUTEVIA NELS | | | | |
| 12.3 | | OM IXOPO ROUTE VIA MR5, SHEPSTONE, CHILLE 0051081 - RICHMOND TO PIETERMARITZBURG | Y, NELSON TO RI | CHMOND RANK NO.NELSON (KPX0023). | | |
| FROM RICHMOND RANK NO.2 NELSON STREET(KPX0023), CHILLEY STREET, DURBAN ROAD, MR5, REGGIE HADEBE(RICHMO ROAD, COLLEGE ROAD, WEST STREET, LANGALIBALELE (LONGMARKET) STREET, CHURCH STREET, BOSHOFF STREET TO F (SYMMONS) CENTRE TAX TERMIANL (KPC0093) | | | | CHURCH STREET, BOSHOFF STREET TO PROFESSOR NYEMBEZI | | |
| | ALEXANDRA RO NELSON (KPX00 | DAD, REGGIE HADEBE (RICHMOND) ROAD, MR5, DU 23). | | ERMARITZ, CHIEF ALBERT LUTHULI (COMMERCIAL) STREET, LLEY STREET, NELSON STREET TO RICHMOND RANK NO.2 ? | | |
| 12.4 | | 0051079 - RICHMOND TO ESTON | | | | |
| | TO ESTON RAN OUTBOUND:FRO | IK OFF P489 (KPX0022). | | ELSON STREET, CHILLEY STREET, SHEPSTONE STREET, MR5, P24,P21 1, P24, MR5, SHEPSTONE STREET, CHILLEY STREET, NELSON STREET TO | | |
| 12.5 | | 0051080 - MASANGAZANE TO RICHMOND. | | | | |
| | INBOUND: FROM TO RICHMOND | M MASANGAZANE – P121/D388 (KPX0025) ROUTE P RANK NO.1-OFF SHEPSTONE STREET (KPX0023). | ASSING, P121, S⊦ | EPSTONE | | |
| | OUTBOUND: FR (KPX0025). | OM RICHMOND RANK NO.1-OFF SHEPSTONE STRE | EET (KPX0023) RC | UTE PASSING SHEPSTONE, P121 TO MASANGAZANE – P121/D388 | | |
| 12.6 | (, | 0051083 - GENGESHE TO RICHMOND. | | | | |
| | INBOUND | | | | | |
| | FROM: GENGES | HE ROUTE - PASSING: D684, P121, MR5, SHEPSTO | NE STREET TO F | ICHMOND RANK NO.1 SHEPSTONE STREET (KPX0024). | | |
| | OUTBOUND | | | | | |
| | FROM: RICHMO | ND RANK NO.1 SHEPSTONE STREET (KPX0024) RC | UTE - PASSING: S | SHEPSTONE STREET, MR5, P121, D684 TO GENGESHE. | | |
| 12.7 | 2206A02206A00 | 0051084 - MAGODA TO RICHMOND. | | | | |
| | INBOUND: FROM | M MAGODA ROUTE - PASSING: D1231, D1229, SHEP | STONE STREET | O RICHMOND RANK NO.1 SHEPSTONE STREET (KPX0024). | | |
| | | | KPX0024) ROUTE | PASSING: SHEPSTONE STREET, D1229, D1231 TO MAGODA. | | |
| 12.8 | | 0051085 - NDALENI TO RICHMOND | | | | |
| | | 1: NDALENI ROUTE - PASSING: D1229, SHEPSTONE | STREET TO RICH | MOND RANK NO. 1-SHEPSTONE STREET (KPX0024). | | |
| | | | | SUEDSTONE STREET D1220 | | |
| | TO NDALENI. | ND RANK NO. 1-SHEPSTONE STREET (KPX0024) R | JUTE - PASSING: | SHEFSIONE SIKELI, DI229 | | |
| 12.9 | | | | | | |
| | INBOUND FROM STREET. | I PHA I HENI TO RICHMOND RANK NO.2-NELSON ST | REET (KPX0023), | D59, MR5, SHEPSTONE STREET, CHILLEY STREET, NELSON | | |
| 1 | OUTBOUND FR PHATHENI. | OM RICHMOND RANK NO. 2-NELSON STREET (KPX | (0023),NELSON ST | REET, CHILLEY STREET, SHEPSTONE STREET, MR5,D59 TO | | |



transport Department: Transport Province of KwaZulu-Natal

GAZETTE LGKZNG46-2024-FEB REGION: ALL

12.10 2206A02206A000051087 - SIMOZOMENI TO RICHMOND.
 INBOUND: FROM SIMOZOMENI ROUTE - PASSING D1230, D1229, SHEPSTONE STREET TO RICHMOND RANK NO.1-SHEPSTONE STREET (KPX0024).
 OUTBOUND: FROM RICHMOND RANK NO.1-SHEPSTONE STREET (KPX0024) ROUTE - PASSING: SHEPSTONE STREET, D1229, D1231, D1230 TO SIMOZOMENI.
 12.11 2206A02206A000051088 - NHLAZUKA TO RICHMOND
 FROM NHLAZUKA, D274,MR5, SHEPSTONE STREET, CHILLEY STREET, NELSON STREET TO RICHMOND RANK NO.2-NELSON STREET (KPX0023) FROM: RICHMOND RANK NO.2-NELSON STREET (KPX0023), CHILLEY STREET, SHEPSTONE STREET, MR5, D274 TO NHLAZUKA.

| | Depa Tran | artment: sport ince of KwaZulu-Natal | | GAZETTE LGKZNG46-2024-FEB REGION: ALL |
|------|--|--|---|--|
| 1) | Application Number: A | PP0170125 | 2) | Gazette Number: LGKZNG46-2024-FEB |
| 3) | Applicant: PS KHESW/ ID NO. 6203105749083 Association: DUNDEE | A TRANSPORT ASSOCIATION | 4) | Applicant Address: P.O BOX 1264 DUNDEE |
| 5) | Existing Licence Holde ID NO. NOT APPLICAB | | 6) | 3000 Existing Licence Holder Address: NOT APPLICABLE |
| 7) | Type of application: N | EW OPERATING LICENCE | 8) | Operating Licence Number: NOTAVAILABLE |
| 9) | Vehicle Type: MINIBUS | ; | 10) | 1 X 15 (SEATED) + 0 (STANDING) |
| 11) | Region: UMZINYATHI | | | |
| 12.1 | FROM DUNDEE TAXI RA PROCEED ALONG VICT R33 TO POMEROY, TUR ALONG THE FORWARD | ORIA STREET, LEFT INTO WILSON STREET (R33), P N INTO SHEPSTONE STREET, PROCEED ALONG SI ROUTE IN REVERSE. | ROCEED | ITH STREET, TURN RIGHT INTO VICTORIA STREET (R68), ALONG WILSON STREET, FOLLOW R33 TO HELPMEKAAR, FOLLOW E STREET, TURN LEFT INTO POMEROY TAXI RANK AND RETURN |
| 12.2 | ALTERNATIVE ROUTE 1 JOHANNESBURG, TURN STREET, PROCEED WIT STREET, TURN LEFT IN INTO WANDERERS STR FORWARD ROUTE IN RI ALTERNATIVE ROUTE 2 N3 TOWARDS JOHANNE PROCEED WITH SIEMEI COMMISSIONER STREE TURN LEFT INTO NOOR REVERSE. | I RIGHT INTO M2, PROCEED WITH M2 OFFRAMP IN H END STREET OFFRAMP INTO ANDERSON STREE TO COMMISSIONER STREET (R24), TURN RIGHT IN EET, TURN LEFT INTO NOORD STREET (JOHANNES VERSE. : FROM DUNDEE TAXI RANK PROCEED AS PER RO SBURG, FOLLOW N3 TO JOHANNESBURG, TURN F AT ROAD, INTO END STREET, INTO ANDERSON STF T (R24), TURN RIGHT INTO RISSIK STREET (M9), TU D STREET (JOHANNESBURG RAILWAY STATION TA | ito sieme et, proci to rissim Sburg r/ Ute Abo' Right int Reet, tup Jrn righ | E ABOVE UP TO N3 AT HEIDELBERG, FOLLOW N3 TO ERT ROAD (M31), PROCEED WITH SIEMERT ROAD, INTO END EED WITH ANDERSON STREET, TURN RIGHT INTO NUGGET (STREET (M9), TURN RIGHT INTO DE VILLIERS STREET, TURN LEFT AILWAY TAXI RANK), OFFLOAD, LOAD AND RETURN ALONG THE VE UP TO N3 AT HEIDELBERG. AT HEIDELBERG TURN RIGHT INTO O M2, PROCEED WITH M2 OFFRAMP INTO SIEMERT ROAD (M31), RN RIGHT INTO NUGGET STREET, TURN LEFT WANDERES STREET, , OFFLOAD, LOAD AND RETURN ALONG FORWARD ROUTE |
| 12.3 | FROM DUNDEE TAXI RA PROCEED ALONG VICT | ORIA STREET (R68), FOLLOW R68/R33, TURN RIGH | T INTO R6 | ITH STREET, TURN RIGHT INTO VICTORIA STREET (R68), 18 FOLLOW R68 TO NQUTHU, TURN RIGHT AT NQUTHU (R68), RIGHT 9 RETURN ALONG THE FORWARD ROUTE IN REVERSE. |
| 12.4 | PROCEED ALONG VICT | NK TURN RIGHT INTO SMITH STREET, PROCEED A DRIA STREET (R68), FOLLOW R68/R33, TURN RIGH 2, PROCEED ALONG P36/2 TURN LEFT INTO NQUTL | T INTO R6 | 11TH STREET, TURN RIGHT INTO VICTORIA STREET (R68), 18 FOLLOW R68 TO NQUTHU, TURN RIGHT AT NQUTHU (R68/P54), NK, OFFLOAD, LOAD AND ALONG THE FORWARD ROUTE IN |
| | BETWEEN DUNDEE TAX | A ASSOCIATION AND NOUTHU TAXI ASSOCIATION BE ALLOCATED TO THOSE MEMBERS AND VEHICL | DATED 20 | CONDUCTED STRICTLY AND IN ACCORDANCE WITH AGREEMENT 06. 01. 03. HICH SPECIFICALLY APPLICATION HAVE BEEN MADE AND |
| 12.5 | 21004P2100F510047349 | - DUNDEE TO DANNHAUSER | | |
| | PROCEED ALONG VICT R621, PROCEED ALONG STREET (R204) AND PR | ORIA STREET (R68), TURN INTO KARL LANDMAN, P 8 R621 TO HATTINGSPRUIT, FOLLOW R621 TO DANI OCEED TO DANNHAUSER TAXI RANK, OFF LOAD A | ROCEED NHAUSEF | NITH STREET, TURN RIGHT INTO VICTORIA STREET (R68), ALONG KARL LANDMAN STREET, FOLLOW R68 TURN RIGHT INTO I, ACROSS THE BRIDGE INTO DANNHAUSER, TURN LEFT INTO MAIN RN ALONG THE FORWARD ROUTE IN REVERSE. |
| 12.6 | FROM DUNDEE TAXI RA PROCEED ALONG VICT INTO R621 PROCEED AL TO NEWCASTLE OFF RA | ORIA STREET (R68), TURN RIGHT INTO KARL LAND LONG R621 TO HATTINGSPRUIT, FOLLOW R621 TO AMP, LEFT TO NEWCASTLE (ALLEN STREET), PRO | MAN STR DANNHAI CEED ALC | IITH STREET, TURN RIGHT INTO VICTORIA STREET (R68), EET, PROCEED ALONG KARL LANDMAN, FOLLOW R68 TURN RIGHT JSER, FOLLOW R621 TO N11, TURN RIGHT INTO N11, FOLLOW N11 JNG ALLEN STREET TURN LEFT INTO TERMINUS STREET, OFFLOAD, LOAD AND RETURN ALONG THE FORWARD ROUTE IN |
| 12.7 | FROM DUNDEE TAXI RA PROCEED ALONG VICT R614, PROCEED ALONG | ORIA STREET (R68), TURN RIGHT INTO KARL LAND | MAN STR TREET OI | IITH STREET, TURN RIGHT INTO VICTORIA STREET (R68), EET, PROCEED ALONG KARL LANDMAN STREET, TURN LEFT INTO R UITHOEK STREET, ACROSS MAIN STREET TO SITHEMBILE, |

| 1 | 24 | 4 | - · |
|-------|---|--|--|
| | | transport | GAZETTE |
| - Sh | | Department: Transport | LGKZNG46-2024-FEB |
| | ALLE ALLE | Province of KwaZulu-Natal | REGION: ALL |
| 12.8 | 21004P2207CF0 | 0047599 - DUNDEE TO ANNIEVILLE | |
| | PROCEED ALON TURN RIGHT IN | TAXI RANK TURN RIGHT INTO SMITH STREI NG VICTORIA STREET (R68), TURN RIGHT IN TO R621 PROCEED ALONG R621 TO HATTIN | ET, PROCEED ALONG SMITH STREET, TURN RIGHT INTO VICTORIA STREET (R68), ITO KARL LANDMAN STREET, PROCEED ALONG KARL LANDMAN STREET, FOLLOW R68 GSPRUIT, FOLLOW R621 TO DANNHAUSER, FOLLOW R621, TURN RIGHT INTO P38, I RANK, OFFLOAD, LOAD AND RETURN ALONG THE FORWARD ROUTE IN REVERSE. |
| | CONDITIONS: N | O PICK UP ALLOWED AT ANNIVILLE AS PER | THE INSTRUCTION OF DUNDEE TAXI ASSOCIATION. |
| 12.9 | PROCEED ALON STREET, PROCI ANNIEVILLE, KW | TAXI RANK TURN RIGHT INTO SMITH STREI NG VICTORIA STREET (R68), TURN LEFT INT EED ALONG UNION STREET, TURN LEFT INT | ET, PROCEED ALONG SMITH STREET, TURN RIGHT INTO VICTORIA STREET (R68), O BROWNING STREET, PROCEED ALONG BROWNING STREET, TURN RIGHT INTO UNION TO ARGYLL STREET, PROCEED ALONG ARGYLL STREET TO P272 FOLLOW P272 TO ND RETURN ALONG FORWARD ROUTE IN REVERSE. VE ROUTE |
| | | | |
| | MAIN ROAD (M3 MAIN ROAD M3 INTO J. S. MARV DUTCH ROAD (M (M4) TURN LEFT | 11), TURN RIGHT INTO MOODLE STREET PIN 1, PROCEED WITH OLD MAIN ROAD, TURN F WICK HIGHWAY (M13), PROCEED WITH J. S. M13), PROCEED WITH OLD DUTCH ROAD ST F INTO ALBERT STREET, THEN UMGENI ROA URN AS PER RETURN ROUTE BELOW AND J | . PROCEED WITH N3 TO CATO RIDGE, ALONG N3 OFF RAMP INTO M13, PROCEED WITH OLD ETOWN, AND OFFLOAD ONLY. PROCEED WITH MOODLE STREET, TURN RIGHT INTO OLD NGHT INTO STAPPLETON ROAD (M5) PROCEED WITH STAPPLETON ROAD (M5), TURN LEFT MARWICK HIGHWAY (M13) ONRAMP, INTO N3, PROCEED WITH N3 OFFRAMP INTO OLD RAIGHT INTO ALICE STREET, OFFLOAD ONLY AT YMCA. PROCEED WITH ALICE STREET D, TURN LEFT INTO CRABBLE STREET, TURN LEFT INTO OSBORNE STREET, OFFLOAD AND THE REMAINDER OF THE FORWARD ROUTE IN REVERSE. |
| | GREYTOWN, PF GREYTOWN RO ROAD (M31), PR STREET, TURN STAPPLETON R N3 OFFRAMP IN WITH ALICE STF OSBORNE STRE ROUTE IN REVE | ROCEED TO NEW HANOVER, AND PROCEED NAD TO ONRAMP TO N3, PROCEED WITH N3, NOCEED WITH OLD MAIN ROAD (M31), TURN RIGHT INTO OLD MAID ROAD (M31), PROCE IOAD (M5), TURN LEFT INTO J. S. MARWICK I ITO OLD DUTCH ROAD (M13), PROCEED WIT REET (M4) TURN LEFT INTO ALBERT STREE EET TO OSBORNE TAXI RANK, OFFLOAD AN RSE. | TO POMEROY, PROCEED TO TUGELA FERRY, PROCEED TO KEATS DRIFT, PROCEED TO TO PIETERMARITZBURG, ENTERING ALONG NEW GREVTOWN ROAD, PROCEED WITH NEW BYPASS CATO RIDGE, PROCEED ALONG N3- OFF RAMP INTO M13, LEFT INTO OLD MAIN RIGHT INTO MODDLE STREET PINETOWN, OFFLOAD ONLY. PROCEED WITH MOODLE ED WITH OLD MAIN ROAD M31, TURN RIGHT INTO STAPPLETON ROAD (MS) PROCEED WITH HIGHWAY (M13), PROCEED WITH J. S. MARWICK HIGHWAY (M13), INTO N3, PROCEED WITH HI OLD DUTCH ROAD STRAIGHT INTO ALICE STREET, OFFLOAD ONLY AT YMCA. PROCEED T, THEN INTO UMGENI ROAD, TURN LEFT INTO CRABBLE STREET, TURN LEFT INTO D LOAD AND RETURN AS PER RETURN ROUTE AND THE REMAINDER OF THE FORWARD |
| | PERMITTED ON RETURN ROUTE | THE RETURN JOURNEY BETWEEN DUNDER E FROM DURBAN TO DUNDEE FROM OSBOU ET, CANONGATE ROAD, INTO THE WESTER | ERS IS ALLOWED ON THE FORWARD JOURNEY, NO SETTING DOWN OF PASSENGERS IS E AND DURBAN. JRNE STREET TAXI RANK INTO FIRST AVENUE JOIN EPSON ROAD, UMGENI ROAD INTO IN FREEWAY (N3) AND PROCEED ALONG N3 AND THE REMAINDER OF THE FORWARD |
| 12.10 | 2207BP2207BP0 | 00050946 - DUNDEE TO SIBONGILE TOWNSH | IP |
| | VICTORIA STRE | | ET, PROCEED ALONG SMITH STREET, PROCEED ALONG SMITH STREET, TURN RIGHT INTO ET, AND PROCEED ALONG CORNHILL STREET STRAIGHT INTO SIBONGILE. OFFLOAD, LOAD |
| 12.11 | 2207BP2207BP0 | 00050947 - DUNDEE TO RORKE'S DRIFT (VIA | BON DOU/DE WAAL). |
| | PROCEED ALON | NG VICTORIA STREET (R68), TURN LEFT INT | ET, PROCEED ALONG SMITH STREET, TURN RIGHT INTO VICTORIA STREET (R68), O WILSON STREET (R33), PROCEED ALONG WILSON STREET, FOLLOW R33, TURN LEFT KE DRIFT, SHIYANE MISSION, OFF LOAD, LOAD AND RETURN ALONG THE FORWARD ROUTE |
| 12.12 | 2207BP2207BP0 | 00050948 - DUNDEE TO WASBANK | |
| | ALONG VICTOR | | OCEED ALONG SMITH STREET, TURN RIGHT INTO VICTORIA STREET (R68), PROCEED ALONG P33-2 TO WASBANK, PROCEED ALONG P33-2, TURN LEFT INTO STATION STREET, HE FORWARD ROUTE IN REVERSE. |
| 12.13 | 2207BP2207BP0 | 00050950 - DUNDEE TO VRYHEID | |
| | WITH R68/33 BE RANK, OFFLOAD CRESCENT, TUI CRESCENT, PRO | COMING R33, PROCEED WITH R33(P34-3) T D ONLY. FROM VRYHEID TAXI RANK TURN L RN LEFT INTO RAILWAY STATION TAXI RANI | ET, PROCEED ALONG SMITH STREET, TURN LEFT INTO VICTORIA STREET (R68), PROCEED O VRYHEID TOWN STRAIGHT INTO CHURCH STREET, TURN RIGHT INTO VRYHEID TAXI LEFT INTO CHURCH STREET, PROCEED ALONG CHURCH STREET STRAIGHT INTO STRETCH K, AND OFFLOAD ONLY. FROM RAILWAY STATION TAXI RANK TURN RIGHT INTO STRECH T INTO VRYHEID TAXI RANK, LOAD ONLY AND RETURN ALONG CHURCH STREET, INTO R33 O ROUTE IN REVERSE |
| 12.14 | 2207BP2207BP0 | 00050958 - DUNDEE TO DUNDEE HOSPITAL | |
| | VICTORIA STRE | | ET, PROCEED ALONG SMITH STREET, PROCEED ALONG SMITH STREET, TURN RIGHT INTO STREET, PROCEED STRAIGHT INTO DUNDEE HOSPITAL, OFFLOAD, LOAD AND RETURN |
| 12.15 | 2207BP2207BP0 | 00050960 - DUNDEE TO STRATHMORE PARK | |
| | | | ET, PROCEED ALONG SMITH STREET, TURN RIGHT INTO VICTORIA STREET (R68), AND TURN ALONG FORWARD ROUTE IN REVERSE. |
| 12.16 | 2207BP2207BP0 | 00050962 - DUNDEE TO PEACEVALE/FOREST | DALE |
| | RIGHT INTO HA WITH HAJEE JA COMMERCIAL S | JEE JAMAL STREET, PROCEED ALONG HAJI MAL STREET INTO FORESTDALE, OFFLOAD | ET, PROCEED ALONG SMITH STREET, TURN RIGHT INTO VICTORIA STREET (R68), TURN EE JAMAL STREET, AND TURN RIGHT INTO PEACEVALE, OFFLOAD AND LOAD. PROCEED I. LOAD. FROM FORESTDALE TURN RIGHT INTO COMMERCIAL STREET, PROCEED ALONG ROCEED ALONG WILSON STREET, TURN RIGHT INTO VICTORIA STREET (R68), PROCEED I RANK |
| L | | | |

| | transport Department: Transport Province of KwaZulu-Natal | GAZETTE LGKZNG46-2024-FEB REGION: ALL |
|-------|---|--|
| 12.17 | 2207BP2207XJ10050582 - DUNDEE TO EMPANGENI | |
| | FROM DUNDEE TAXI RANK TURN RIGHT INTO SMITH STREET, PROCEED PROCEED ALONG VICTORIA STREET (R68), FOLLOW R68/R33, TURN RIG BABANANGO, FOLLOW R68 UP TO R34, TURN RIGHT INTO R34, FOLLOW EMPANGENI (R34), PROCEED ALONG R34 TO EMPANGENI, STRAIGHT IN OFFLOAD, LOAD AND RETURN ALONG THE FORWARD ROUTE IN REVER | HT INTO R88, FOLLOW R88 TO NQUTHU, PROCEED ALONG R88 TO R34 TO MELMOTH, FOLLOW R34 TO NKWALENI, TURN LEFT TOWARDS TO MAIN ROAD, TURN RIGHT INTO WEIGHTMAN STREET TAXI RANK, |
| | ALONG VICTORIA STREET (R68), FOLLOW R68/R33 TO VRYHEID, TURN F (R34), INTO R66, AND PROCEED TO ULUNDI TAXI RANK, OFFLOAD ONLY | ALONG SMITH STREET, TURN LEFT INTO VICTORIA STREET (R68), PROCEED NGHT INTO VRYHEID BYPASS (R34) PROCEED ALONG R34 TOWARDS ULUNDI 7. FROM ULUNDI TAXI RANK RETURN TO R34, FOLLOW R34 TO MELMOTH, PROCEED ALONG R34 TO EMPANGENI STRAIGHT INTO MAIN ROAD, TURN TURN ALONG THE FORWARD ROUTE IN REVERSE. |
| 12.18 | | SMITH STREET, TURN RIGHT INTO VICTORIA STREET (R68), PROCEED ALONG WILSON STREET, FOLLOW R33 TO HELPMEKAAR, FOLLOW R33 TO POMEROY XI RANK AND RETURN ALONG ROUTE IN REVERSE. |
| 12.19 | KZPRERC2725833 - DUNDEE TO STRATHFORD FARM | |
| | FROM DUNDEE TAXI RANK TURN RIGHT INTO SMITH STREET, FROM SM STRATHFORD FARM AND RETURN WITH PASSENGERS USING THE SAM | |

| | | transport Department: Transport Province of KwaZulu-Natal | | GAZETTE LGKZNG46-2024-FEB REGION: ALL |
|------|--|--|---|---|
| 1) | Application Nun | nber: APP0170088 | 2) | Gazette Number: LGKZNG46-2024-FEB |
| 3) | Applicant: SB S ID NO. 58042007 Association: TH | | 4) | Applicant Address: AA 1179 THUTHKA ROAD UMLAZI CC 4031 |
| 5) | Existing Licence ID NO. 59121356 | e Holder: AM SIBIYA 999081 | 6) | Existing Licence Holder Address: M123 MGOBHOZI AREA UMGABABA AMANZIMTOTI 4155 |
| 7) | Type of applicat | ion: DECEASED TRANSFER | 8) | Operating Licence Number: LGKZN1103000411 |
| 9) | Vehicle Type: M | | 10) | 1 X 15 (SEATED) + 0 (STANDING) |
| 11) | Region: NINGIZI | MU 1 | | |
| 12.1 | FROM MAGABHE RIGHT P97 PICK ALBERT LUTHUL N2 FREEWAY, T | AND DROP, TURN LEFT R102 AT EMAKETHE EBOMVU, I LI FREEWAY STRAIGHT TO BROOK STREET. RANK 68. PI | DROP ONLY. ROCEED WIT | IE TOWNSHIP TURN LEFT P197 PICK AND DROP. TURN FIRST TURN LEFT P578 DROP, TURN RIGHT N2 (128), LEFT M4 INKOSI TH R102 DROP TO WINKLESPRUIT, TURN LEFT R603, TURN RIGHT N P197, RIGHT TURN P578 DROP ONLY, TURN LEFT TO N2 (128), ANK 68. |
| | STATION, TURN RIGHT ADAMS R /KINGSWAYO, F ISIPHINGO RANI SOUTH RIGHT S | ENI TAXI RANK RIGHT SIDIYA HIGHWAY PICK AND DROP LEFT R102 DROP TURN, LEFT P97 DROP, TURN RIGHT F IOAD AMANZIMTOTI, TURN RIGHT R102 KINGSWAY ROA IOAD STRAIGHT TO PROSPECTON ROAD BECOMING R1 K. BACK TO N2 NORTHBOUND, TURN LEFT TO M4/ INKOS | 2197 PICK AN D, TURN ARG 02, TURN LE SI ALBERT LI ROAD BECC | HT P197 PICK AND DROP, TURN LEFT D300 TO IFRACOM RAILWAY ND DROP, RIGHT P578 OR R603 DROP LEFT N2 FREEWAY, TURN DUND AT AMANZIMTOTII RAILWAY STATION, PROCEED WITH R102 FT OLD MAIN ROAD, RIGHT INWABI ROAD, LEFT THOMAS LANE- UTHUL, LEFT HIMALAYAS ROAD DROP OUT ONLY, TURN RIGHT MING UMBILO ROAD, TURN RIGHT GALE STREET, TURN RIGHT |
| 12.2 | THE ROUTES AF ROAD, LEFT JEF JOYNER ROAD, | FELS ROAD, RIGHT OLD MAIN ROAD, LEFT INWABI ROA | D, LEFT THO | I2 NORTHBOUND, TURN LEFT JOYNER ROAD BECOMING JEFFELS MAS LANE TO THE RANK. OR N2 NORTHBOUND, RURN RIGHT MAIN ROAD, TURN RIGHT INWABI ROAD, ROAD, TURN LEFT |
| 12.3 | FROM MAGABHE | 0055024 - MAGABHENI TO UMKOMAAS ENI TAXI RANK, TURN LEFT SIDIYA HIGHWAY, TURN RIG), RANK AT UMKOMAAS RAILWAY STATION AND RETURN | | RN LEFT P541, TURN LEFT PP78 SHERPSTONE ROAD AND IME ROUTE. |

| | | transport Department: Transport Province of KwaZulu-Natal | | GAZETTE LGKZNG46-2024-FEB REGION: ALL |
|-----------|---|--|-----|--|
| 1) | Application Nun | nber: APP0170201 | 2) | Gazette Number: LGKZNG46-2024-FEB |
| 3) | Applicant: MJ D ID NO. 68092755 Association: SC | LAMINI 576088 INQOBA SIMUNYE TAXI OWNERS ASSOCIATION | 4) | Applicant Address: 5 SHALE PLACE AVOCA HIILS DURBAN NORTH 4051 |
| 5) | Existing Licence ID NO. 57031553 | e Holder: BS VEZI 374089 | 6) | Existing Licence Holder Address: P O BOX 55422 HARDING KWA ZULU NATAL |
| | Trues of suplices | | • | |
| 7) | | | 8) | Operating Licence Number: LGKZN1203000003 |
| 9) 11) | Vehicle Type: M Region: NINGIZ | | 10) | 1 X 15 (SEATED) + 0 (STANDING) |
| 12.1 | | 0054816 - MARKET ROAD RANK 59 TO HARDING. | | |
| 12.2 | FROM DURBANS MARKET ROAD TURN INTO M4 SOUTH COAST, PROCEED TO THE N2 SOUTH COAST BOUND FREEWAY. TRAVEL PAST DURBAN AIRPORT, AMANZIMTOTI, UMKOMAAS, SCOTTBURGH, SEZELA, HIBBERDENE AND PORT SHEPSTONE TURN INTO N2 PASS MARBURG, PADDOCK ANI IZINGOLWENI TO HARDING. RETURN. FROM HARDING TAXI RANK PICK UP PASSENGERS AND TURN INTO N2 AND PROCEED ALONG SAME ROAD UP TO ISIPINGO. TURN INTO JOYNER ROAD (ISIPINGO WEST) AT THE JUNCTION TURN LEFT INTO JEFFELS AND TURN RIGHT INTO WILCOX. AT THE NEXT ROBOT DRIVE PAST INTERSECTION WITH BALTEX AND PROCEED PAST ROBOT INTERSECTION WITH STROUD INTO RIVE ISIPINGO RAIL TURN LEFT INTO OLD MAIN ROA TO REUNION. DRIVE TO ROBOT M30 UMLAZI AND TURN LEFT FOR ABOUT 100 METRES AND DROP PASSENGERS. TURN BACK INTO M30 AND PROCEED TO ROBOT NEXT TO GLEBLANDS HOSTELS (R102) DRIVE INTO SOUTH COAST ROAD, UMBILO R102, ROSSBURGH, CONGELA, KING EUWARD HOSPITAL, DALBRIDGE TURN INTO GALE STREET AND PROCEED TO WEST STREET, TURN INTO WARWICK AVENUE, TURN RIGHT INTO ALICE STREET, TURN LEFT INTO ALBERT, TURN RIGHT INTO UMNGENI, TURN INTO SOLDIERS WAY, TURN INTO LEOPOLD STREET AND INTO MARKIC ROAD. 2 2206RK22019010054851 - PINETOWN TO MATATIELE. | | | |
| | FROM PINETOWN TAXI RANK (OPPOSITE GOLDEN PLATE TAKE AWAY AND MALLS PHARMACY) PICK UP PASSENGERS AND PROCEED ALONG HILL STREET AT THE ROBOT TURN LEFT INTO MOODIE STREET AT THE NEXT ROBOT TURN RIGHT INTO OLD MAIN ROAD AND PROCEED INTO CROMPTOL STREET. DRIVE INTO M13 TOWARDS N3 FREEWAY TO DURBAN. TRAVEL PASS BRISTON ROAD AND PROCEED ALONG N3 TO DURBANS CITY CENTEF TURN INTO M4, PROCEED TO THE N2 SOUTH COAST BOUND FREEWAY. TRAVEL PASS BURBAN AIRPORT, AMANZIMTOTI, UMKOMAAS, SCOTTBURGI SEZELA, HIBBERDENE AND PORT SHEPSTONE AND PROCEED PAST IZINGOLWENI, HARDING, KOKSTAD (R166) TURN INTO KOKSTAD TAXI RANK. RETURN PICK UP PASSENGERS AND DRIVE INTO R166 ROAD AFTER KOKSTAD TURN INTO N2 TO DURBAN INTERNATIONAL AIRPORT. AT ISIPINGO DRIVE LEF TURN INTO JOYNER ROAD (ISIPINGO WEST) AT THE JUNCTION TURN LEFT INTO JEFFELS AND TURN RIGHT INTO WILCOX. AT THE NEXT ROBOT DRIVE PAST INTERSECTION WITH BALTEX AND PROCEED PAST ROBOT TURN LEFT INTO JEFFELS AND TURN RIGHT INTO WILCOX. AT THE NEXT ROBOT OLD MAIN ROAD TO REUNION. DRIVE TO ROBOT M30 UMLAZI AND TURN LEFT FOR ABOUT 100 METRES AND DROP PASSENGERS. TURN BACK INTO M30 AND PROCEED TO ROBOT NEXT TO GLEBLANDS HOSTELS (R102) DRIVE INTO M4 SOUTH COAST FREEWAY AND PROCEED TO ISIPINGO MAI SOUTH CO LEFT TO OLD MAIN ROAD AND TURN INTO MOODIE STREET AND TURN RIGHT INTO HILL STREET AND DROP PASSENGERS AT PINETOWN TAXI RANK. | | | |
| 12.3 | | 0054860 - 25. PINETOWN TO PORT SHEPSTONE. | | |
| | FROM PINETOWN TAXI RANK (OPPOSITE GOLDEN PLATE TAKE AWAY AND MALLS PHARMACY) PICK UP PASSENGERS AND PROCCED ALONG HILL STREET AT THE ROBOT TURN LEFT INTO MOODIE STREET AT THE NEAVE TO ROBOT TURN RIGHT INTO OLD MAIN ROAD AND PROCEED INTO CROMPTON STREET. DRIVE INTO M13 TOWARDS N3 FREEWAY TO DURBAN. TRAVEL PASS BUISTON ROAD AND PROCEED ALONG N3 TO DURBAN?S CITY CENTER TURN INTO M4, PROCEED TO THE N2 SOUTH COAST BOUND FREEWAY. TRAVEL PASS BURBAN AIRPORT, AMANZIMTOTI, UMKOMAAS, SCOTTBURGH, SEZELA, HIBBERDENE TURN INTO R102 A AND PROCEED PASS UMZUMBE, PUMULA, MELVILLE, BANANA BEACH, SUNWICH PORT, ANERLEY, SOUTH PORT, SEA PARK, UMTENTWENI, PORT SHEPSTONE (TAXI CITY/RYDER STREET RANK). RETURN. FROM PORT SHEPSTONE TAXI RANK PROCEED ALONG THE SAME ROAD TO DURBANS INTERNATIONAL AIRPORT TURN LEFT INTO ISIPINGO. TURN LEFT INTO JOYNER ROAD (ISIPINGO WEST) AT THE JUNCTION TURN LEFT INTO JEFFELS AND TURN RIGHT INTO WILCOX. AT THE NEXT ROBOT DRIVE PAST INTERSECTION WITH BALTEX AND PROCEED PAST ROBOT INTERSECTION WITH STROUD INTO R102 ISIPINGO RAIL. TURN LEFT INTO OLD MAIN ROAD TO REUNION. DRIVE TO ROBOT M30 UMLAZI AND TURN LEFT FOR ABOUT 100 METRES. TURN BACK INTO M30 AND PROCCEED TO TO RDIN ROAD TO REUNION. DRIVE TO ROBOT M30 UMLAZI AND TURN LEFT FOR ABOUT 100 METRES. TURN ACK INTO M30 AND PROCCEED FOR DROBT INTERSECTION WITH BALTEX AND DROCEED PAST ROBOT INTERSECTION WITH STROUD AND ROCEED FOR DROBT MAD TURN LEFT INTO OLD MAIN ROAD TO REUNION. DRIVE TO ROBOT M30 UMLAZI AND TURN LEFT FOR ABOUT 100 METRES. TURN ACK INTO M30 AND PROCEED TO ROBOT MENT | | | |

| | | transport | GAZETTE | | | | |
|------|--|---|--|--|--|--|--|
| 1 | | Department: Transport | LGKZNG46-2024-FEB | | | | |
| | SAUGE SAUGE | Province of KwaZulu-Natal | REGION: ALL | | | | |
| 12.4 | 2206LS31001F10 | 0054951 - 28. WEMA TO BIZANA. | | | | | |
| | AIRPORT, AMAN AIRPORT, PORT PASSENGERS) | NZIMTOTI, UMKOMAAS, SCOTTBURGH, SEZELA. FEDWARD, UMTAMVUNA RIVER, MITCHEL BRID GUMZANA OFF RAMP (DROP PASSENGERS), LU | , PROCEED TO THE N2 SOUTH COAST BOUND FREEWAY. TRAVEL PAST DURBAN HIBBERDENE AND PORT SHEPSTONE TURN INTO R61. TRAVEL PASS MARGATE GE, WILD COAST INTERNATIONAL HOLIDAY RESORT, SEA VIEW STORE (DROP IXHOLO (DROP PASSENGERS), REDOUBT (DROP PASSENGERS), NTLAKWE (DROP FT/RIGHT INTO BIZANA TAXI RANK AND DROP PASSENGERS VIA NOMLACU AND | | | | |
| | RETURN. | | | | | | |
| | UP PASSENGEF STORE, WILD C MARGATE AIRP AMANZIMTOTI, I TURN LEFT INTO ROBOT INTERS TURN LEFT FOF | RS TRAVELING TO DURBAN AT THE FOLLOWING OAST SUN AND CROSSS UMTAMVUNAS MITCH ORT AND PORT SHEPSTONE TURN INTO N2 FR DURBAN AIRPORT. DRIVE ALONG THE FOLLOW O JEFFELS AND TURN RIGHT INTO WILCOX. AT ECTION WITH STROUD INTO R102 ISIPINGO RA | S MARKET ROAD VIA BROOK STREET. TURN INTO R61 TOWARDS PORT EDWARD. PICK POINTS: QOTYANA, NTLAKWE, REDOUBT, LUKHOLO, GUMZANA OFF RAMP, SEA VIEW EL BRIDGE, TRAVEL PAST THE FOLLOWING PLACES PORT EDWARD, MARGATE, EEWAY. TRAVEL PAST HIBBERDENE, SEZELA, SCOTTBUGH, UMKOMAAS, ING DROP UP POINTS. TURN INTO JOYNER ROAD (ISIPINGO WEST) AT THE JUNCTION THE NEXT ROBOT DRIVE PAST INTERSECTION WITH BALTEX AND PROCEED PAST IL TURN LEFT INTO OLD MAIN ROAD TO REUNION. DRIVE TO ROBOT M30 UMLAZI AND RN BACK INTO M30 AND PROCEED TO ROBOT NEXT TO GLEBLANDS HOSTELS AND K (WEMA). | | | | |
| 12.5 | 2206RK2100771 | 0054844 - 16. PINETOWN TO HARDING. | | | | | |
| | STREET AT THE STREET. DRIVE TURN INTO M4, | E ROBOT TURN LEFT INTO MOODIE STREET AT INTO M13 TOWARDS N3 FREEWAY TO DURBAN | E AWAY AND MALLS PHARMACY) PICK UP PASSENGERS AND PROCCED ALONG HILL THE NEXT ROBOT TURN RIGHT INTO OLD MAIN ROAD AND PROCEED INTO CROMPTON N. TRAVEL PASS BRISTON ROAD AND PROCEED ALONG N3 TO DURBANS CITY CENTER REEWAY. TRAVEL PASS DURBAN AIRPORT, AMANZIMTOTI, UMKOMAAS, SCOTTBURGH, AND AT HARDING DROP PASSENGERS. | | | | |
| | FROM HARDING JUNCTION TURI PAST ROBOT IN AND TURN LEFT (R102) DRIVE IN INTO ST. JOHNS | N LEFT INTO JEFFELS AND TURN RIGHT INTO V ITERSECTION WITH STROUD INTO R102 ISIPING IF FOR ABOUT 100 METRES AND DROP PASSEN ITO M4 SOUTH COAST FREEWAY AND PROCEE | CEED UP TO ISIPINGO AND TURN INTO JOYNER ROAD (ISIPINGO WEST) AT THE VILCOX. AT THE NEXT ROBOT DRIVE PAST INTERSECTION WITH BALTEX AND PROCEED 30 RAIL. TURN LEFT INTO OLD MAIN ROAD TO REUNION. DRIVE TO ROBOT M30 UMLAZI GERS. TURN BACK INTO M30 AND PROCEED TO ROBOT NEXT TO GLEBLANDS HOSTELS D TO ISIPINGO M4 SOUTH COAST TURN INTO N3, TURN LEFT INTO M7 QUEENSBURG INN ROAD AND TURN INTO MOODIE STREET AND TURN RIGHT INTO HILL STREET AND | | | | |
| 12.6 | 21004R21008S1 | 0054847 - 17. PINETOWN TO IZINGOLWENI. | | | | | |
| | STREET AT THE STREET. DRIVE TURN INTO M4, | E ROBOT TURN LEFT INTO MOODIE STREET AT INTO M13 TOWARDS N3 FREEWAY TO DURBAN PROCEED TO THE N2 SOUTH COAST BOUND F | E AWAY AND MALLS PHARMACY) PICK UP PASSENGERS AND PROCCED ALONG HILL THE NEXT ROBOT TURN RIGHT INTO OLD MAIN ROAD AND PROCEED INTO CROMPTON N. TRAVEL PASS BRISTON ROAD AND PROCEED ALONG N3 TO DURBANS CITY CENTER REEWAY. TRAVEL PASS DURBAN AIRPORT, AMANZIMTOTI, UMKOMAAS, SCOTTBURGH, GERS. TRAVEL TOWARDS PADDOCK TO IZINGOLWENI TAXI RANK. | | | | |
| | RETURN. | RETURN. | | | | | |
| | (ISIPINGO WEST WITH BALTEX A DRIVE TO ROBO NEXT TO GLEBL LEFT INTO M7 O | T) AT THE JUNCTION TURN LEFT INTO JEFFELS IND PROCEED PAST ROBOT INTERSECTION WI DT M30 UMLAZI AND TURN LEFT FOR ABOUT 10 LANDS HOSTELS (R102) DRIVE INTO M4 SOUTH | JRN BACK ALONG N2 TO DURBAN. DRIVE TO ISIPINGO AND TURN INTO JOYNER ROAD AND TURN RIGHT INTO WILCOX. AT THE NEXT ROBOT DRIVE PAST INTERSECTION IT STROUD INTO RID2 ISIPINGO RAIL. TURN LEFT INTO OLD MAIN ROAD TO REUNION. 0 METRES AND DROP PASSENGERS. TURN BACK INTO M30 AND PROCEED TO ROBOT COAST FREEWAY AND PROCEED TO ISIPINGO M4 SOUTH COAST TURN INTO N3, TURN 00BOT TURN LEFT TO OLD MAIN ROAD AND TURN INTO MOODIE STREET AND TURN WWN TAXI RANK. | | | | |
| 12.7 | 2206RK3100KI10 | 0054868 - 27. PINETOWN TO TABANKULU. | | | | | |
| | STREET AT THE STREET. DRIVE TURN INTO M4, | E ROBOT TURN LEFT INTO MOODIE STREET AT INTO M13 TOWARDS N3 FREEWAY TO DURBA PROCEED TO THE N2 SOUTH COAST BOUND F RDENE AND PORT SHEPSTONE. TRAVEL PAST | E AWAY AND MALLS PHARMACY) PICK UP PASSENGERS AND PROCCED ALONG HILL THE NEXT ROBOT TURN RIGHT INTO OLD MAIN ROAD AND PROCEED INTO CROMPTON N. TRAVEL PASS BRISTON ROAD AND PROCEED ALONG N3 TO DURBANS CITY CENTER REEWAY. TRAVEL PASS DURBAN AIRPORT, AMANZIMTOTI, UMKOMAAS, SCOTTBURGH, IZINGOLWENI, HARDING, KOKSTAD, MT AYLIFF AND NEAR SUGAR BUSH TURN LEFT TO | | | | |
| | RETURN. | | | | | | |
| | JUNCTION TURI PAST ROBOT IN AND TURN LEFT | N LEFT INTO JEFFELS AND TURN RIGHT INTO V ITERSECTION WITH STROUD INTO R102 ISIPINO | BAN. PROCEED TO ISIPINGO. TURN LEFT INTO JOYNER ROAD (ISIPINGO WEST) AT THE VILCOX. AT THE NEXT ROBOT DRIVE PAST INTERSECTION WITH BALTEX AND PROCEED 30 RAIL. TURN LEFT INTO OLD MAIN ROAD TO REUNION. DRIVE TO ROBOT M30 UMLAZI 5. TURN BACK INTO M30 AND PROCEED TO ROBOT NEXT TO GLEBLANDS HOSTELS | | | | |
| 12.8 | 2206LS21009Z10 | 2206LS21009Z10054955 - 32. WEMA TO KOKSTAD. | | | | | |
| | FROM DURBANS MARKET ROAD TURN INTO M4 SOUTH COAST, PROCEED TO THE N2 SOUTH COAST BOUND FREEWAY. TRAVEL PAST DURBAN AIRPORT, AMANZIMTOTI, UMKOMAAS, SCOTTBURGH, SEZELA, HIBBERDENE AND PORT SHEPSTONE TURN INTO N2 PASS MARBURG, PADDOCK, IZINGOLWENI, HARDING AND TURN RIGHT INTO KOKSTAD. | | | | | | |
| | RETURN. | | | | | | |
| | DRIVE PAST INT OLD MAIN ROAD | TERSECTION WITH BALTEX AND PROCEED PAS D TO REUNION. DRIVE TO ROBOT M30 UMLAZI | I TURN LEFT INTO JEFFELS AND TURN RIGHT INTO WILCOX. AT THE NEXT ROBOT T ROBOT INTERSECTION WITH STROUD INTO R102 ISIPINGO RAIL. TURN LEFT INTO AND TURN LEFT FOR ABOUT 100 METRES DROP PASSENGERS. TURN BACK INTO M30 02) AND PROCEED ALONG PENDLEBURY TO SWINTON ROAD TAXI RANK (WEMA). | | | | |

| | transport transport | GAZETTE |
|-------|--|---|
| 9 | Department: | LGKZNG46-2024-FEB |
| 4 | Transport Province of KwaZulu-Natal | REGION: ALL |
| 12.9 | 2206LS22019O10054962 - WEMA TO MATATIELE. | |
| 12.5 | | T, PROCEED TO THE N2 SOUTH COAST BOUND FREEWAY. TRAVEL PAST DURBAN |
| | AIRPORT, AMANZIMTOTI, UMKOMAAS, SCOTTBURGH, SEZELA | , HIBBERDENE AND PORT SHEPSTONE TURN INTO N2 PASS MARBURG, PADDOCK, IFF. PAST SUGAR BUSH, PAST RHODE THEN TO RANK TURN INTO JOYNER ROAD |
| | WITH BALTEX AND PROCEED PAST ROBOT INTERSECTION W | S AND TURN RIGHT INTO WILCOX. AT THE NEXT ROBOT DRIVE PAST INTERSECTION ITH STROUD INTO R102 ISIPINGO RAIL. TURN LEFT INTO OLD MAIN ROAD TO REUNION. |
| | DRIVE TO ROBOT M30 UMLAZI AND TURN LEFT FOR ABOUT 10 TO GLEBLANDS HOSTELS (R102) AND PROCEED ALONG PENE | 00 METRES DROP PASSENGERS. TURN BACK INTO M30 AND PROCEED TO ROBOT NEXT DLEBURY TO SWINTON ROAD TAXI RANK (WEMA). |
| 12.10 | 21004R2100HE10054967 - WEMA TO PORT SHEPSTONE. | |
| | AIRPORT, AMANZIMTOTI, UMKOMAAS, SCOTTBURGH, SEZELA BANANA BEACH, SUNWICH PORT, ANERLEY, SOUTH PORT, AS ST. MITCHEALS, UVUNGO. MANABA (MARINE DRIVE), RAMSGA BRAEMER STORE, MUNSTER, GLENMORE BEACH, LEISURE B. AND RETURN TO PORT SHEPSTONE (TAXI/RYDER STREET RA WEST) AT THE JUNCTION TURN LEFT INTO JEFFELS AND TUR AND PROCEED PAST ROBOT INTERSECTION WITH STROUD IN | 5T, PROCEED TO THE N2 SOUTH COAST BOUND FREEWAY. TRAVEL PAST DURBAN , HIBBERDENE. TURN INTO R102 A AND PROCEED PAST UMZUMBE, PUMULA, MELVILLE, FA PARK, UMTENTWENI. TRAVEL ALONG MARINE DRIVE, OLSO BEACH, SHELLY BEACH, NTE, SANLAMEER, TRAFALGAR, PALM BEACH, PROCEED ALONG IZINGOLWENI ROAD TO AY, PORT EDWARD, WILD COAST SUN, CARRIBEAN ESTATE, MZAMBA CRAFT VILLAGE INK). PROCEED INTO N2 TOLL ROAD TO DURBAN. TURN INTO JOYNER ROAD (SIPINGO N RIGHT INTO WILCOX. AT THE NEXT ROBOT DRIVE PAST INTERSECTION WITH BALTEX ITO R102 ISIPINGO RAIL. TURN LEFT INTO OLD MAIN ROAD TO REUNION. DRIVE TO S DROP PASSENGERS. TURN BACK INTO M30 AND PROCEED TO ROBOT NEXT TO BURY TO SWINTON ROAD TAXI RANK (WEMA). |
| 12.11 | 2206LS3100KI10054970 - WEMA TO TABANKULU. | |
| | | T, PROCEED TO THE N2 SOUTH COAST BOUND FREEWAY. TRAVEL PAST DURBAN I, HIBBERDENE AND PORT SHEPSTONE. TRAVEL PAST IZINGOLWENI, HARDING,) TABANKULU TAXI RANK. |
| | JUNCTION TURN LEFT INTO JEFFELS AND TURN RIGHT INTO N PAST ROBOT INTERSECTION WITH STROUD INTO R102 ISIPIN | ABAN. PROCEED TO ISIPINGO. TURN INTO JOYNER ROAD (ISIPINGO WEST) AT THE WILCOX. AT THE NEXT ROBOT DRIVE PAST INTERSECTION WITH BALTEX AND PROCEED GO RAIL. TURN LEFT INTO OLD MAIN ROAD TO REUNION. DRIVE TO ROBOT M30 UMLAZI S. TURN BACK INTO M30 AND PROCEED TO ROBOT NEXT TO GLEBLANDS HOSTELS AD TAXI RANK (WEMA). |
| 12.12 | 2206LS21008S10054817 - 4. MARKET ROAD RANK 59 TO IZING | DLWENI. |
| | AIRPORT, AMANZIMTOTI, UMKOMAAS, SCOTTBURGH, SEZELA TURN LEFT TO IZINGOLWENI RANK. FROM IZINGOLWENI TAX UP TO ISIPINGO. TURN INTO JOYNER ROAD (ISIPINGO WEST) NEXT ROBOT DRIVE PAST INTERSECTION WITH BALTEX AND LEFT INTO OLD MAIN ROAD TO REUNION. DRIVE TO ROBOT N BACK INTO M30 AND PROCEED TO ROBOT NEXT TO GLEBLAN CONGELA, KING EDWARD HOSPITAL, DALBRIDGE TURN INTO | IT, PROCEED TO THE N2 SOUTH COAST BOUND FREEWAY. TRAVEL PAST DURBAN I, HIBBERDENE AND PORT SHEPSTONE TURN INTO N2 PASS MARBURG, PADDOCK AND I RANK PICK UP PASSENGERS AND TURN INTO N2 PAND PROCEED ALONG SAME ROAD AT THE JUNCTION TURN LEFT INTO JEFFELS AND TURN RIGHT INTO WILCOX. AT THE PROCEED PAST ROBOT INTERSECTION WITH STROUD INTO R102 ISIPINGO RAIL. TURN 1800 UMLAZI AND TURN LEFT FOR ABOUT 100 METRES AND DROP PASSENGERS. TURN IDS HOSTELS (R102) DRIVE INTO SOUTH COAST ROAD, UMBILO R102, ROSSBURGH, GALE STREET AND PROCEED TO WEST STREET, TURN INTO WARWICK AVENUE, TURN 18GHT INTO UMNGENI, TURN INTO SOLDIERS WAY, TURN INTO LEOPOLD STREET AND |
| 12.13 | 2206LS22024E10054818 - 5. MARKET ROAD 59 TO KOKSTAD. | |
| | | IT, PROCEED TO THE N2 SOUTH COAST BOUND FREEWAY. TRAVEL PAST DURBAN , HIBBERDENE AND PORT SHEPSTONE TURN INTO N2 PASS MARBURG, PADDOCK, |
| | RETURN | |
| | ROAD (ISIPINGO WEST) AT THE JUNCTION TURN LEFT INTO JI INTERSECTION WITH BALTEX AND PROCEED PAST ROBOT IN TO REUNION. DRIVE TO ROBOT M30 UMLAZI AND TURN LEFT | VINTO N2 AND PROCEED ALONG SAME ROAD UP TO ISIPINGO. TURN INTO JOYNER EFFELS AND TURN RIGHT INTO WILCOX. AT THE NEXT ROBOT DRIVE PAST TERSECTION WITH STROUD INTO R102 ISIPINGO RAIL.TURN LEFT INTO OLD MAIN ROAD FOR ABOUT 100 METRES AND DROP PASSENGERS.TURN BACK INTO M30 AND DRIVE INTO M4 SOUTH COAST FREEWAY AND PROCEED TO MARKET ROAD. |
| 12.14 | AIRPORT, AMANZIMTOTI, UMKOMAAS, SCOTTBURGH, SEZELA | IT, PROCEED TO THE N2 SOUTH COAST BOUND FREEWAY. TRAVEL PAST DURBAN N, HIBBERDENE AND PORT SHEPSTONE TURN INTO N2 PASS MARBURG, PADDOCK, D PROCEED TO MATATIELE TAXI RANK PICK UP PASSENGERS. |
| | RETURN | |
| | JEFFELS AND TURN RIGHT INTO WILCOX. AT THE NEXT ROBO INTERSECTION WITH STROUD INTO R102 ISIPINGO RAIL.TURN | INGO. TURN INTO JOYNER ROAD (ISIPINGO WEST) AT THE JUNCTION TURN LEFT INTO OT DRIVE PAST INTERSECTION WITH BALTEX AND PROCEED PAST ROBOT I LEFT INTO OLD MAIN ROAD TO REUNION. DRIVE TO ROBOT M30 UMLAZI AND TURN N BACK INTO M30 AND PROCEED TO ROBOT NEXT TO GLEBLANDS HOSTELS (R102) MARKET ROAD. |
| 12.15 | 2206LS22067A10054830 - 12. MARKET ROAD RANK 59 TO POR | |
| | AIRPORT, AMANZIMTOTI, UMKOMAAS, SCOTTBURGH, SEZELA | T, PROCEED TO THE N2 SOUTH COAST BOUND FREEWAY. TRAVEL PAST DURBAN , HIBBERDENE. TURN INTO R102 A AND PROCEED PASS UMZUMBE, PUMULA, MELVILLE, EA PARK, UMTENTWENI, PORT SHEPSTONE (TAXI CITY/RYDER STREET RANK). |
| | JOYNER ROAD (ISIPINGO WEST) AT THE JUNCTION TURN LEF INTERSECTION WITH BALTEX AND PROCEED PAST ROBOT IN ROAD TO REUNION. DRIVE TO ROBOT M30 UMLAZI AND TURN TO GLEBLANDS HOSTELS (R102) DRIVE INTO SOUTH COAST F TURN INTO GALE STREET AND PROCEED TO WEST STREET. | E ROAD TO DURBAN'S INTERNATIONAL AIRPORT TURN LEFT AT ISIPINGO. TURN INTO T INTO JEFFELS AND TURN RIGHT INTO WILCOX. AT THE NEXT ROBOT DRIVE PAST TERSECTION WITH STROUD INTO RI02 ISIPINGO RAIL TURN LEFT INTO OLD MAIN & LEFT FOR ABOUT 100 METRES. TURN BACK INTO M30 AND PROCEED TO ROBOT NEXT ROAD, UMBILO R102, ROSSBURGH, CONGELA, KING EDWARD HOSPITAL, DALBRIDGE TURN INTO WARWICK AVENUE, TURN RIGHT INTO ALICE STREET, TURN LEFT INTO WARY, TURN INTO LEOPOLD STREET AND INTO MARKET ROAD. |



transport Department: Transport

GAZETTE LGKZNG46-2024-FEB

REGION: ALL

12.16 2206RK21009Z10054848 - PINETOWN TO KOKSTAD

> FROM PINETOWN TAXI RANK (OPPOSITE GOLDEN PLATE TAKE AWAY AND MALLS PHARMACY) PICK UP PASSENGERS AND PROCCED ALONG HILL FROM PINETOWN TAXI RANK (OPPOSITE GOLDEN PLATE TAKE AWAY AND MALLS PHARMACY) PICK UP PASSENGERS AND PROCCED ALONG HILL STREET AT THE ROBOT TURN LEFT INTO MOODIE STREET AT THE NEXT ROBOT TURN RIGHT INTO OLD MAIN ROAD AND PROCCED INTO CROMPTON STREET. DRIVE INTO M13 TOWARDS N3 FREEWAY TO DURBAN. TRAVEL PASS BRISTON ROAD AND PROCEED ALONG N3 TO DURBAN'S CITY CENTER TURN INTO M4, PROCEED TO THE N2 SOUTH COAST BOUND FREEWAY. TRAVEL PASS DLD DURBAN AIRPORT, AMANZIMTOTI, UMKOMAAS, SCOTTBURGH, SZELAL, HIBBERDENE AND PORT SHEPSTONE DROP PASSENGERS. DRIVE PASS IZINGOLWENI, HARDING AND TURN INTO RIAG TO AND PROCEED ALONG N3 TO DURBAN'S CITY CENTER TURN INTO M4, PROCEED TO THE N2 SOUTH COAST BOUND FREEWAY. TRAVEL PASS DLD DURBAN AIRPORT, AMANZIMTOTI, UMKOMAAS, SCOTTBURGH, SZELAL, HIBBERDENE AND PORT SHEPSTONE DROP PASSENGERS. DRIVE PASS IZINGOLWENI, HARDING AND TURN INTO RIAG TO KOKSTAD AND DROP PASSENGERS. FROM KOKSTAD TAXI RANK PICK UP PASSENGERS AND TRAVEL ALONG THE SAME ROUTE TO ISIPINGO AND TURN INTO JOYNER ROAD (ISIPINGO WEST) AT THE JUNCTION TURN LEFT INTO JEFFELS AND TURN RIGHT INTO WILCOX. AT THE NEXT ROBOT DRIVE PAST INTERSECTION WITH BALTEX AND PROCEED PAST ROBOT INTERSECTION WITH STROUD INTO RIQ2 ISIPINGO RAIL. TURN LEFT INTO OLD MAIN ROAD TO REUNION. DRIVE TO ROBOT M30 UMLAZI AND TURN EFT FOR ABOUT 100 METRES AND DROP PASSENGERS. TURN BACK INTO M30 AND PROCEED TO ROBOT NEXT TO GLEBLANDS HOSTELS (RIQ2) DRIVE INTO M4 SOUTH COAST FREEWAY AND DROCEED TO ISIPINGO M4 SOUTH COAST TURN INTO N3, TURN LEFT INTO M7 QUEENSBURG INTO ST. JOHNS AVENUE NEXT ROBOT TURN LEFT TO OLD MAIN ROAD AND TROCH TO OLD MAIN ROAD AND TURN RIGHT INTO HILL STREET AND DROP PASSENGERS AT PINETOWN TAXI RANK.

| | | transport Department: Transport Province of KwaZulu-Natal | | GAZETTE LGKZNG46-2024-FEB REGION: ALL | |
|------|---|--|---------------------------------------|---|--|
| 1) | Application Nur | nber: APP0170145 | 2) | Gazette Number: LGKZNG46-2024-FEB | |
| 3) | Applicant: MM M ID NO. 74090960 Association: UN | MBHELE 205083 AZIMKHULU TAXI OWNERS ASSOCIATION | 4) | Applicant Address: P O BOX 131 UMZIMKHULU 3297 | |
| 5) | Existing Licence ID NO. 5810040 | e Holder: GP XABA 149087 | 6) | Existing Licence Holder Address: P O BOX 204 UMZIMKHULU 3297 | |
| 7) | Type of applicat | tion: RENEWAL AND NORMAL TRANSFER | 8) | Operating Licence Number: LGKZN0503001061 | |
| 9) | Vehicle Type: M | IINIBUS | 10) | 1 X 13 (SEATED) + 0 (STANDING) | |
| 11) | Region: HARRY | GWALA | | | |
| 12.1 | FROM UMZIMKU TURN RIGHT JO | 0047050 - UMZIMKULU TO MATATIELE JLU TAXI RANK TURN RIGHT JOIN R56 PASS CLYDESDA IN R56 PASS WIMPY,PROCEED JOIN HOPE STREET PR TREET TO MATATIELE TAXI RANK AND RETURN ON THE | OCEED AND | AND PASS IBISI TOWNSHIP, RIETVLEI LOCATION PROCEED AND TURN LEFT JOIN R56 PASS CEDAVILLE PROCEED AND TURN RIGHT TE. | |
| 12.2 | PROCEED AND | 0047056 - FROM UMZIMKULU TAXI RANK TURN RIGHT JC PASS RIETVLEI LOCATION PROCEED AND PASS NGQU JOIN HOPE STREET TURN RIGHT JOIN DOWER STREET | MARHENI JU | ICEED PASS CLYDSDALE J.S.S. PROCEED AND PASS IBISI/ SHIP CTION PROCEED AND TURN RIGHT JOIN R56, PASS WIMPY D TAXI RANK AND RETURN ON THE SAME ROUTE. | |
| 12.3 | UMZIMKHULU T, N3 PASS CAMPE ROAD PROCEEL TURN RIGHT TC | ERDOWN PASS MARIAN HILL TOLL PLAZA PROCEED AN D JOIN M31 OLD MAIN ROAD (DROP OFF) AND PROCEED D BEREA ROAD JOIN WEST STREET AND TURN LEFT TO | D TURN LEF D AND TURN BROOK ROA | OND PROCEED AND TURN RIGHT JOIN UMLAAS ROAD AND JOIN TO M1 RICHMOND ROAD OFF RAMP TURN LEFT TO RICHMOND RIGHT TO CROMPTON ROAD TURN LEFT TO M13 PROCEED AND D AND TURN TO DURBAN THEATRE LANE TAXI RANK. R56 PASS IXOPO,PASS RICHMOND TURN RIGHT TO UMLAAS ROAD | |
| | JOIN N3 TAKE M LEFT TO M13 JC THEATRE LANE RETURN ROUTE | 113 OFF RAMP PROCEED ON M13 TURN LEFT TO M31 O INN N3 PROCEED TURN RIGHT TO BEREA ROAD JOIN WI TAXI RANK. E:FROM THEATRE LANE TAXI RANK JOIN WEST STREET | LD MAIN ROA EST STREET | TO COMPACT TO BE AND TURN RIGHT TO CROMPTON TURN AND TURN LEFT TO BROOK ROAD AND TURN RIGHT TO DURBAN TO RUSSELL STREET TURN LEFT TO PINE STREET JOIN N3 PASS 56 PASS RICHMOND PASS IXOPO PROCEED TURN RIGHT TO | |
| 12.4 | UMZIMKHULÚ T. | | | | |
| | FROM UMZIMKULU TAXI RANK TURN RIGHT JOIN R56 PASS CLYDESDALE LOCATION PROCEED AND PASS IBISI LOCATION PROCEED AND PASS RIETVLEI LOCATION AND HOSPITAL PROCEED AND TURN LEFT JOIN N2 PASS MT. AYLIFF PASS MT. FRERE. THERE ARE DROP OFFS, PASS QUMBU. THERE ARE DROP OFFS PROCEED AND PASS TSOLO BRANCH PROCEED PASS NORTH CREST CROSS UMTATA BRIDGE PROCEED AND TURN RIGHT. JOIN EAGLE STREET TO UMTATA MAIN TAXI RANK AND RETURN ON THE SAME ROUTE. | | | | |
| 12.5 | 3100L3100O500047954 - FROM UNZIMKHULU TAXI RANK TURN LEFT JOIN R56 PROCEED AND PASS CARISBROOK STATION PROCEED AND PASS AND HOPEWELL BRANCH AND TURN LEFT JOIN MARGARET STREET PASS IXOPO HIGH SCHOOL PROCEED AND PASS KFC AND TURN RIGHT TO IXOPO TAXI RANK AND RETURN ONTHE ROUTE. N.B.THERE ARE PICK-UPS AND DROP-OFFS ALONG THE WAY. | | | | |
| 12.6 | 3100LL21007710047955 - FROM UMZIMKULU TO DESTINATION :HARDING FROM UMZIMKULU TAXI RANK TURN RIGHT JOIN R56 PROCEED AND PASS CLYDESDALE PROCEED AND PASS IBISI TOWNSHIP PROCEED AND PASS RIETVLEI SECONDARY SENIOR SECONDARY SCHOOL PROCEED AND TURN RIGHT TO RIETVLEI TAXI RANK AND HOSPITAL THERE ARE DROP-OFF AND PICK-UPS RETURN BACK AND TURN RIGHT JOIN R56 PROCEED ABND TURN LEFT AT MAGALELA JOIN N2 DROP -OFF AND PICK-UPS PROCEED AND TURN RIGHT JOIN MARCHISON STREET AND CROSS MASGRAVE STREET PROCEED AND TURN LEFT JOIN FIELD STREET TO HARDING TAXI RANK AND RETURN ON THE SAME ROUTE. | | | | |
| 12.7 | 3100LL3100LL00047956 - UMZIMKULU - RIETVLEI FROM UMZIMKHULU TAXI RANK TURN RIGHT JOIN R56 PROCEED AND PASS CLYDESDALE PASS MABHOLIDI BRANCH AND THERE ARE DROP-OFFS & PICK-UPS PASS STRAL HOEK BRANCH (DROP-OFF & PICK-UPS) PROCEED TO ELUTHUMENI THERE ARE (DROP-OFFS & PICK-UPS) PROCESS TO KWAZULU AND SLOVAS (DROP-OFFS & PICK-UPS) PROCESS TO DUZE & S.DAMOVI THERE ARE (DROP-OFFS & PICK-UPS) PROCEED AND CROSS MATUGULU BRIDGE, TO MLOZANA (DROP-OFFS & PICK-UPS) PROCEED AND CROSS BISI LOCATION TO ESIMPINTSHWENI & ESIHLAHLENI (DROP-OFFS & PICK-UPS) PROCEED & CROSS ELUCINGWENI BRIDGE TO KOKSHILL STOP (DBOP-OFF & PICKUPS) PROCEED TO KWANKOSI STOP (DROP-OFFS & PICK-UPS) PROCEED TO KWANKOSI STOP (DROP-OFFS & PICK-UPS) PROCEES & PASS GRAVE YARD TO PHOLAPAKI & MAHOBE BRANCH (DROP-OFFS & PICK-UPS) PROCEED TO KWANKOSI STOP (DROP-OFFS & PICK-UPS) PROCEES & PASS GRAVE YARD TO PHOLAPAKI & MAHOBE BRANCH (DROP-OFFS & PICK-UPS) PROCEED AND PASS KWANOBILA SCHOOL & RIETVLEI J.S.S. PROCEED AND CROSS DONKERHOEK BRIDGE & PASS BRIDGE PASS ERHAWUKA BRANCH TURN RIGHT TAXI RANK AND RETURN ON THE SAME ROUTE. | | | | |
| 12.8 | FROM UMZIMKH JOIN ALEXANDE | | PROCEED TU | ASS RICHMOND PROCEED AND PASS THORNVILLE PROCEED AND RN RIGHT JOIN LANGALIBALELE STREET PROCEED TURN LEFT FURN ON THE SAME ROUTE. | |

| | transport Department: Transport Province of KwaZulu-Natal | | GAZETTE LGKZNG46-2024-FEB REGION: ALL | | |
|------|--|-----|--|--|--|
| 1) | Application Number: APP0170148 | 2) | Gazette Number: LGKZNG46-2024-FEB | | |
| 3) | Applicant: FV MBHELE ID NO. 6305240768082 Association: BERGVILLE TAXI ASSOCIATION | 4) | Applicant Address: P O BOX 397 BERGVILLE | | |
| 5) | Existing Licence Holder: NOT APPLICABLE ID NO. NOT APPLICABLE | 6) | 3350 Existing Licence Holder Address: NOT APPLICABLE | | |
| 7) | Type of application: NEW OPERATING LICENCE | 8) | Operating Licence Number: LGKZN0303001455 | | |
| 9) | Vehicle Type: MINIBUS | 10) | 1 X 15 (SEATED) + 0 (STANDING) | | |
| 11) | Region: UTHUKELA | | | | |
| 12.1 | I 2202F721001900047611 - EMMAUSE- BERGVILLE EMMAUSE TO BERGVILLE, STRAIGHT WITH P394, TURN LEFT TO P10-2, TURN LEFT TO P11-1, TURN RIGHT TO WEST STREET, TURN LEFT TO BERVILLE TAXI RANK AND RETURN TO THE SAME ROUTE. | | | | |
| 12.2 | 2 2202ER2202ER00047775 - BERGVILLE TO PIETERMARITZBURG FROM BERGVILLE TAXI RANK STRAIGHT WITH HIGH STREET, TURN RIGHT TO SHARRAT STREET, RIGHT TO SOUTH STREET, TURN LEFT TO P11-1, TURN RIGHT TO N3, TURN LEFT TO CHURCH STREET, TURN LEFT TO PIETERMARITZBURG TAXI RANK. | | | | |

| | | ransport epartment: ansport rovince of KwaZulu-Natal | | GAZETTE LGKZNG46-2024-FEB REGION: ALL |
|------|---|---|------------------------------|--|
| 1) | Application Numbe | r: APP0170188 | 2) | Gazette Number: LGKZNG46-2024-FEB |
| 3) | Applicant: HS BUTH ID NO. 61010507170 Association: MAHL | | 4) | Applicant Address: PO BOX 503 MAHLABATHINI 3865 |
| 5) | Existing Licence Ho ID NO. 57110954810 | older: KO BUTHELEZI)88 | 6) | Existing Licence Holder Address: P O BOX 503 MAHLABATHINI 3865 |
| 7) | Type of application LICENCE | DECEASED TRANSFER AND NEW OPERATING | 8) | Operating Licence Number: LGKZN0803000423 |
| 9) | Vehicle Type: MINIE | | 10) | 1 X 15 (SEATED) + 0 (STANDING) |
| 11) | Region: ZULULAND | | | |
| 12.1 | FROM ULUNDI PLAZ STRAIGHT INTO N3. TURN RIGHT INTO C ARGYLE STREET (M | PROCEED ALONG N3 UNTIL DURBAN, TURN LEFT INTO SBORNE TAXI RANK (DURBAN STATION) OFF-LOAD AND | ALICE S D LOAD, NTO N2 | ROCEED LEFT ALONG R66 UNTIL JOINING DOKODWENI RAM PLAZA TREET AND OFF-LOAD, TURN RIGHT UNNGENI ROAD (R102) AND PROCEED WITH STAMFORT HILL ROAD AND TURN RIGHT INTO NORTH OR PROCEED WITH M4 NORTH AND JOIN N2 NORTH AT FE. |
| 12.2 | 2206YH2207XJ10051 | 905 - ULUNDI TO EMPANGENI | | |
| | FROM ULUNDI PLAZA TAXI RANK JOIN PRINCESS MAGOGO ROAD AND PROCEED TO KIND DINIZULU HIGHWAY (R66) AND JOIN R34 AND TURN INTO BIYELA STREET TO OK TAXI RANK, OFFLOADING AND LOADING , REJOIN R34 TO MAXWELL OLD TAXI RANK LOAD AND OFF-LOAD. RETURN TO ULUNDI PLAZA TAXI RANK USING THE SAME ROUTE. | | | |
| 12.3 | FROM ULUNDI PLAZA TAXI RANK JOIN PRINCESS MAGOGO ROAD AND PROCEED TO KIND DINIZULU HIGHWAY (R66) AND JOIN R34, TURN LEFT TO | | | |
| 12.4 | MELMOTH, TURN LEFT INTO VICTORIA STREET INTO MELMOTH TAXI RANK. RETURN TO ULUNDI PLAZA TAXI RANK USING THE SAME ROUTE. 2206YH2207J510051907 - ULUNDI TO VRYHEID FROM ULUNDI PLAZA TAXI RANK JOIN PRINCESS MAGOGO ROAD AND PROCEED TO KIND DINIZULU HIGHWAY (R66). TURN LEFT INTO R34 AND PROCEED ALONG THE ROAD INTO VRYHEID AND JOIN CHURCH STREET INTO VRYHEID PLAZA TAXI RANK, OFF-LOAD AND LOAD. PROCEED TO STRETCH CRESCENT STREET DIRECT TO THE RAILWAY STATION TAXI RANK. RETURN TO ULUNDI PLAZA TAXI RANK USING THE SAME ROUTE. | | | |
| 12.5 | | 908 - ULUNDI TO NONGOMA | | |
| | | A TAXI RANK JOIN PRINCESS MAGOGO ROAD AND PRO LOAD AND LOAD. RETURN TO ULUNDI PLAZA TAXI RAN | | O KIND DINIZULU HIGHWAY, TURN RIGHT INTO R66 AND PROCEED 3 THE SAME ROUTE. |
| 12.6 | 2206YH2209QU1005 | 1910 - ULUNDI TO MANDINI | | |
| | | | | ROCEED UNTIL JOINING R102 AND TURN RIGHT PASSING A TAXI RANK. RETURN TO ULUNDI PLAZA TAXI RANK USING THE |
| 12.7 | 2206YH11008Z10051 | 912 - ULUNDI TO JOHANNESBURG | | |
| | FROM ULUNDI PLAZA TAXI RANK JOIN PRINCESS MAGOGO ROAD AND JOIN R66 SOUTH, PROCEED AND JOIN R34 NORTH, JOIN N11 NORTH TO R23 PASSING VOLKRUST AND JOIN N3 NORTH AND TURN LEFT INTO VOSLOORUS TAXI RANK, OFFLOAD AND REJOIN N3 NORTH. JOIN M1 NORTH INTO M2 EAST TURNING INTO RISSIK STREET PROCEED AND TURN RIGHT INTO DEVILLIERS STREET AND TURN LEFT INTO WANDERERS STREET, PARK CITY TAXI RANK, OFF-LOAD AND LOAD. RETURN TO ULUNDI PLAZA TAXI RANK USING THE SAME ROUTE. | | | |
| 12.8 | 2206YH2207EP1005 | 1913 - ULUNDI TO NKANDLA | | |
| L | | A TAXI RANK JOIN PRINCESS MAGOGO ROAD AND JOIN DLA TAXI RANK, OFF-LOAD AND LOAD. RETURN TO ULU | | OUTH AND JOIN R68 NORTH. TURN LEFT INTO NKANDLA ROAD AND AZA TAXI RANK USING THE SAME ROUTE. |
| 12.9 | 2206YH2206YH0005 | 1915 - ULUNDI TO NQUTHU VIA BABANANGO | | |
| | FROM ULUNDI PLAZ TAXI RANK. PROCE ROUTE. | A TAXI RANK JOIN PRINCESS MAGOGO ROAD AND JOIN ED ALONG R68 TO NQUTHU TAXI RANK, OFF-LOAD AND | I R66 SC LOAD. | OUTH AND JOIN R68 TO BABANANGO, OFF-LOAD AT BABANANGO RETURN BACK TO ULUNDI PLAZA TAXI RANK USING THE SAME |

| | | transport Department: Transport Province of KwaZulu-Natal | | GAZETTE LGKZNG46-2024-FEB REGION: ALL |
|------|--|---|-----------------------------------|--|
| 1) | Application Nur | nber: APP0170250 | 2) | Gazette Number: LGKZNG46-2024-FEB |
| 3) | Applicant: F ME ID NO. 67091303 Association: UN | | 4) | Applicant Address: S725 STREET 108048 UMLAZI 4031 |
| 5) | Existing Licenc ID NO. 64011353 | e Holder: MW MBAMBO 377087 | 6) | Existing Licence Holder Address: H98 UMLAZI TOWNSHIP PO UMLAZI DURBAN 4066 |
| 7) | Type of application | tion: RENEWAL AND DECEASED TRANSFER | 8) | Operating Licence Number: LGKZN1203001382 |
| 9) | Vehicle Type: N | | 10) | 1 X 15 (SEATED) + 0 (STANDING) |
| 11) | Region: NINGIZ | MU 2 | | |
| 12.1 | FROM APPROVI MDAKANE ROAL LEFT TO APPRO | D BECOMING ROAD R1902, PICK AND 'DROP, TURN LEFT IN | NTO PRINO CH LANE, " | E ROAD, TURN LEFT INTO KING DINGANE LEFT INTO SIBUSISO CE MCWAYIZENI AND TURN LEFT INTO ISIPINGO OLD MAIN ROAD TURN RIGHT INTO NWABI ROAD BACK TO ISIPINGO OLD MAIN E. |
| 12.2 | 2202IR239IVY00 | 048878 - UMLAZI TO QUEEN STREET | | |
| | KING DINGANE, MSHIYENI MEM WARWICK AVEN STREET, RIGHT | LEFT INTO SIBUSISO MDAKANE ROAD R1902 PICK N' DRC DRIAL HOSPITAL, BACK TO MANGOSUTHU HIGHWAY, LEFT JUE, TURN RIGHT TO WEST STREET DROP PASSENGERS / | OP LEFT IN TINTO R1 ALONG W | IOAD LEFT INTO KING DINGANE BORABORA TURN AROUND TO ITO MANGOSUTHU HIGH WAY PICK 'N DROP LEFT INTO PRINCE 02, RIGHT INTO M4, LEFT INTO MOORE ROAD RIGHT INTO EST STREET RIGHT INTO POINT ROAD RIGHT INTO FISHER IELD STREET, LEFT INTO QUEEN STREET TAXI RANK AND |
| | OR | | | |
| | | TREET, RIGHT INTO RUSSELL STREET, LEFT INTO LEOPO IARKET, AND PROCEED TO THE TAXI RANK. | LD STREE | T, LEFT INTO MARKET ROAD, INTO THE SERVICE ROAD BEHIND |
| | RETURN | | | |
| | FROM QUEEN S | TREET TAXI RANK, RIGHT INTO RUSSELL STREET, LEFT IN RE ROAD, INTO INKOSI ALBERT LUTHULI FREEWAY (M4), / | NTO LEOP AND PROC | OLD STREET, LEFT INTO MARKET ROAD, INTO WILLIAMS ROAD, SEED TO UMLAZI ALONG THE FORWARD ROUTE IN REVERSE. |
| | LUTHULI FREEV | | D ROUTE | AMS ROAD, LEFT INTO MOORE ROAD, INTO INKOSI ALBERT IN REVERSE NB:NO PICKING UP OF PASSENGERS IN THE CBD ON |
| 12.3 | 2202IR239QA30 | 0048879 - UMLAZI- DALTON ROAD (INANDA NU). | | |
| | INTO SIBUSISO SARNIA ROAD F STOP IN DALTO RETURN. | MDAKANE ROAD BECOMING ROAD R1902, PICK 'N DROP, 3 'ASS ROSSBURGH, RIGHT TURN UMBILO ROAD RIGHT TUP N ROAD. | Joining S Rn Gale S | LEFT INTO KING DINGANE, BORABORA TURN TO KING DINGANE OUTH COAST ROAD, EDWIN SWALES VC DRIVE, M7 RIGHT INTO STREET TURN RIGHT INTO DALTON ROAD TO APPROVED TAXI |
| | RIGHT INTO SO FORWARD ROU | UTH COAST ROAD, INTO MANGOSUTHU HIGHWAY (M30), F TE IN REVERSE TO UMLAZI TAXI RANK AT UMLAZI STATIO | RIGHT INT N NORTH | |
| 12.4 | FROM APPROVI BACK INTO KING TURN LEFT INTO | G DINGANE LEFT INTO SIBUSISO MDAKANE ROAD BECOMI | NE RÒAD NG ROAD \D, TURN | TURN LEFT KING DINGANE, BORABORA ROAD TURN AROUND R1902 PICK 'N DROP, TURN LEFT INTO PRINCE MCWAHYENZI AND RIGHT INTO R102 TURN LEFT INTO PROSPECTION INDUSTRIAL |
| 12.5 | 2202IR2395FB00 | 048882 - UMLAZI - SWANFIELD ROAD (ASHLEY). | | |
| | DINGANE LEFT MSHIYENI MEM TURN LEFT INT | SIBUSISO MDAKANE ROAD BECOMING ROAD R1902 PICK ' DRIAL HOSPITAL TURN LEFT TO R102 UMBILO ROAD, BERI O M13 AND TURN LEFT INTO RICHMOND ROAD, TURN RIGH AA ROAD TO APPROVED TAXI STOP IN SWANFIELD ROAD, | n drop t Ea road It into a | LEFT KING DINGANE BORABORA TURN AROUND BACK TO KING URN LEFT MANGOSUTHU HIGHWAY PICK 'N DROP PRINCE AND PROCEED INTO AND ALONG THE WESTERN FREEWAY (N3) LEXANDRA ROAD, CLARK ROAD RIGHT INTO MOSS ROAD RIGHT D, AND RETURN ALONG THE SAME ROUTE TO UMLAZI NORTH TAXI |

| | | transport Department: Transport Province of KwaZulu-Natal | | GAZETTE LGKZNG46-2024-FEB REGION: ALL |
|------|--|---|------------------------------|--|
| 1) | Application Nun | nber: APP0170271 | 2) | Gazette Number: LGKZNG46-2024-FEB |
| 3) | Applicant: IM MI ID NO. 79030754 Association: HL | | 4) | Applicant Address: P.O BOX 1767 EMONDLO |
| 5) | Existing Licence ID NO. NOT APP | e Holder: NOT APPLICABLE PLICABLE | 6) | 3105 Existing Licence Holder Address: NOT APPLICABLE |
| 7) | Type of applicat | ion: NEW OPERATING LICENCE | 8) | Operating Licence Number: NOTAVAILABLE |
| 9) | Vehicle Type: M | INIBUS | 10) | 1 X 15 (SEATED) + 0 (STANDING) |
| 11) | Region: ZULULA | AND | - | |
| 12.1 | 2207W31205GJ1 | 0054643 - MVUNYANE TO JOHANNESBURG | | |
| | TAKE R34, PASS STANDERTON, T | UTRECHT, UNTIL YOU REACH N11, TURN RIGHT TO | VOLKSRUST, U RN TO VOSLOO | NQUTU, BLOODRIVER ROAD, TURN RIGHT AND PASS BLOODRIVER SING R23, CONTINUE ON P4/6, THAT BECOMES P4/5, CONTINUE RUS TAXI RANK, OFF LOAD PASSENGERS AND PROCEED ALONG ETURN ALONG THE SAME ROUTE. |
| 12.2 | 2207XJ2202BQ10054640 - MVUNYANE TO NEWCASTLE FROM MVUNYANE TAXI RANK, JOIN P199, TURN LEFT INTO P258 TO MEET P54, AT THE INTERSECTION OF NQUTU TO BLOOD RIVER, PROCEED ALONG R34, AND PASS UTRECHT, TURN LEFT INTO R37, INTO OSIZWENI ROAD, TURN LEFT INTO N11 TURN LEFT SHORTLY AND TURN RIGHT INTO R84 INTO ALLEN STREET, PROCEED TO NEWCASTLE TAXI RANK AND RETURN ALONG THE SAME ROUTE. | | | |
| 12.3 | 2207XJ2206LS10054644 - MVUNYANE TO DURBAN FROM MNUVYANE TAXI RANK, JOIN P199 AT THE STOP SIGN, TURN RIGHT USING P258 AND PASS MONDLO, TURN RIGHT INTO R14 AND PASS VRYHEID INTO R34 AND PASS MELMOTH, TURN RIGHT INTO R34, PASS MELMOTH INTO R32 AND PASS ESHOWE INTO R20, PASS GINGINDLOVU INTO R23 INTO STANGER AND PASS INTO R15 INTO FREEWAY R28, OFF RAME BALLITO, INTO UMGENI ROAD, PASS DURBAN STATION INTO SOLDIERS WAY, PROCEED TO BEREA MARKET AND INTO UNIVERSITY PARK TAXI RANK AND RETURN ALONG THE SAME ROUTE. | | | |
| 12.4 | 2207XJ2207BP10 | 0054641 - MVUNYANE TO DUNDEE | | |
| | FROM MVUNYANE TAXI RANK, JOIN P199 AT THE INTERSECTION TURN LEFT INTO P258, TURN RIGHT MONDLO, AND PROCEED AND PASS NKANDE PASS GRACE INTO P54, TURN RIGHT TO BLOODRIVER, INTO R33, TURN LEFT DUNDEE TAXI RANK AND PROCEED TO, TURN TO THE RANK, OFF LOAD AND PICK UP AND RETURN ALONG THE SAME ROUTE | | | |
| 12.5 | 2207XJ2207GY10 | 0054642 - MVUNYANE TO NQUTU | | |
| | | NE TAXI RANK JOIN P199, AT THE INTERSECTION, TO PICK UP PASSENGERS AND RETURN ALONG THE SA | | P258 INTO R9, TURN LEFT AND PROCEED TO NQUTU TAXI RANK, |
| 12.6 | 2207XJ2207J510 | 054638 - MVUNYANE TO VRYHEID | | |
| | REACH EMONDL | | NSIMBI ROAD, T | T P258 WHICH IS MONDLO, NQUTU ROAD, TURN RIGHT UNTIL YOU JRN LEFT R14 TO VRYHEID INTO VRYHEID ROAD, INTO R34, TURN UP AND RETURN, |
| 12.7 | FROM MNVUNY/ UTRECHT, TURN HEIDELBERG PF | N RIGHT TO N11 PROCEED PASS VOLKSRUST USING ROCEED ON N3 PASS VOSLOORUS PROCEED AND T | G R23 CONTINUE | GHT TO JOIN BLOODRIVER ROAD, CROSS R33 AND JOIN R34 PASS PASS STANDERTON PASS BALFOUR TURN RIGHT TO JOIN N3 IN ROAD OFFRAMP JOIN ALBANY ROAD ,TURN LEFT TO JOIN JACK (PASSENGERS AND RETURN TO MVUNYANE TAXI RANK. |

| | Dep Tra | ansport partment: nsport vince of KwaZulu-Natal | | GAZETTE LGKZNG46-2024-FEB REGION: ALL |
|------------|---|---|---|--|
|) | Application Number: | APP0170274 | 2) | Gazette Number: LGKZNG46-2024-FEB |
|) | Applicant: JV GUMED ID NO. 5905100679084 Association: NTUZUN | | 4) | Applicant Address: 3 ELLANDS ROAD WESTRIDGE DURBAN 4319 |
| 5) | Existing Licence Hold ID NO. 5505245485084 | | 6) | Existing Licence Holder Address: 147 AVOCA HILLS DRIVE DURBAN KWA ZULU NATAL 4051 |
| 7) | Type of application: F | ENEWAL AND DECEASED TRANSFER | 8) | Operating Licence Number: LGKZN1403000334 |
|)) | Vehicle Type: MINIBU | | 10) | 1 X 15 (SEATED) + 0 (STANDING) |
| 1) 2.1 | Region: GREATER NO | 28 - NTUZUMA TO PHOENIX (UMHLANGA) | | |
| | FROM THE STARTING 4 WITHIN NTUZUMA TO HIGHWAY RIGHT INTO DRIVE RIGHT INTO LIG ROAD AND PROCEED | POINT (ITHENDELE DRIVE TAXI RANK)NEAI WWSHIP ALONG ITHENDELE DRIVE LEFT I INTO M41 LEFT INTO UMHLANGA ROCKS L HT HOUSE ROAD LEFT INTO AN ON RAMP | NTO NTUZUMA ACC DRIVE INTO LIGHTH TO THE M4 RIGHT I | OPPING CENTRE ALONG ANY OF THE INNER CIRCLE ROUTES 1 TO SESS ROAD INTO INDUSTRIAL PARK ROAD LEFT INTO PHOENIX OUSE ROAD LEFT INTO TANAGER WAY RIGHT INTO LAGOON NTO ARGYLE ROAD LEFT INTO UMGENI ROAD LEFT INTO UMGEN TERNATIVE ROUTE ALONG THE M25 LEFT INTO THE N2 RIGHT |
| 2.2 | 2206S92206MY0004930 | 0 - KWAMASHU TO NTUZUMA | | |
| | TO THE INNER CIRCLE 6.1.1 ALTERNATIVE RC FROM KWAMASHU MA INGCEBO DRIVE, RIGH TO THE INNER CIRCLE | ROUTES WITHIN NTUZUMA AND TO THE F UTE IN TAXI RANK ON MALANDELA ROAD, INTO I NTO IBHUCU DRIVE, RIGHT INTO UMBH/ ROUTES WITHIN NTUZUMA TAKE-OUT AN | ANK ON ITHENDEL BHEJANE ROAD, L ALANE, RIGHT INTO | EFT INTO NYALA ROAD, INTO ITHENDELE DRIVE AND PROCEED E DRIVE NEAR BHEKUZULU DRIVE. EFT INTO NYALA ROAD, INTO UNDIYAZANA GROVE, INTO I HOBHE AVENUE, LEFT INTO ITHENDELE DRIVE AND PROCEED YT ON ITHENDELE DRIVE NEAR BHEKUZULU DROVE. |
| | ROUTE(S) 1 TO 4 ABO 6.3. KWAMASHU CROS FROM KWAMASHU CR | RANK, LEFT INTO NTUZUMA ACCESS ROAI (Z, AND TO THE END POINT ON ITHENDELE SROADS TO NTUZUMA OSSROADS TAXI RANK, LEFT INTO MALAN IENDELE DRIVE AND PROCEED TO ANY OF | DRIVE AND BHEKU DELA ROAD, LEFT I | NDELE DRIVE AND PROCEED TO ANY OF THE INNER CIRCLE JZULU DRIVE TAXI RANK. NTO KWAMASHU HIGHWAY (M25), LEFT INTO NTUZUMA ACCESS E ROUTE(S) 1 TO 4 ABOVE, UNTIL THE END POINT ON ITHENDELE |
| 12.3 | FROM ITHENDELE DRI RIGHT INTO KWAMASI | IU HIGHWAY (M25) INTO NORTH COAST RC | DAD INTO UMGENI F | ANY OF ROUTES (S) 1 TO 4 ABOVE INTO NTUZUMA ACESS ROAD ROAD (PROCEED TO SOLDIER'S WAY AND TO SOLDIER'S WAY TA RENARY ROAD AND PROCEED TO CENTENARY ROAD TAXI RANK. |
| | ROUTES 1 TO 4 ABOVE | | NTO THE N2 LEFT | ANY OF THE INNER CIRCLE ROUTES WITHIN NTUZUMA AS PER INTO INANDA ROAD (M21) INTO SEA COW LAKE ROAD RIGHT INTO |
| | UMGENI ROAD (M19) A | LONG UMGENI ROAD AND PROCEED TO T | HE END POINTS AS | |
| | OLD DUTCH ROAD (LE | POINT IN 1.1 ABOVE INTO KWAMASHU HIG FT INTO CENTENARY ROAD AND PROCEEL O SOLDIER'S WAY TAXI RANK. | HWAY RIGHT INTO TO CENTENARY F | THE N2 ALONG THE N2 LEFT INTO THE N3 ALONG THE N3 INTO KOAD TAXI RANK OR INTO ALICE STREET RIGHT INTO SOLDIER'S |
| | ROAD RIGHT INTO BRI | CKHILL ROAD INTO POINT ROAD RIGHT IN | TO BAY TERRACE F | IORTH COAST ROAD INTO UMGENI ROAD LEFT INTO ARGYLE RIGHT INTO STANGER STREET LEFT INTO ORDNANCE ROAD LEFT PROCEED TO SOLDIER'S WAY TAXI RANK OR INTO LEOPOLD D CENTENARY ROAD TAXI RANK. |
| 2.4 | 2206MY2206RK000492 | 96 - NTUZUMA TO PINETOWN | | |
| | WITHIN NTUZUMA TOW INTO THE N2 ALONG T | VNSHIP ALONG ITHENDELE DRIVE LEFT IN | TO NTUZUMA ACCE RAMP RIGHT INTO | ZENTRE ALONG ANY OF THE INNER CIRCLE ROUTES 1 TO 4 EDD ROAD RIGHT INTO KWAMASHU HIGHWAY (M25) TURN RIGHT UMGENI ROAD (M19) INTO ST JOHNS AVENUE RIGHT INTO OLD O THE END POINT ON HILL STREET. |
| | FROM THE STARTING INTO OLD MAIN ROAD AND | RIGHT INTO MOODIE STREET RIGHT INTO | HILL STREET AND F | INTO THE N2 ALONG THE N2 INTO THE N3 INTO THE M13 RIGHT PROCEED TO THE END POINT ON HILL STREET. |
| | VOLEK ROAD LEFT IN ESCOM ROAD RIGHT I LEFT INTO MALCOLM | O SHEPSTONE ROAD LEFT INTO REGENT NTO OLD MAIN ROAD RIGHT INTO TRAFFO | STREET RIGHT INT RD ROAD LEFT INT ALEXANDER ROAD | INTO UMGENI ROAD (M19) ALONG THE M19 RIGHT INTO OTTO O CHELSEA AVENUE LEFT INTO CHELSEA AVENUE LEFT INTO O HILLCLIMB ROAD LEFT INTO KYALAMI ROAD INTO CIRCUIT ROA) LEFT INTO OLD MAIN ROAD RIGHT INTO MOODIE STREET RIGHT |
| 2.5 | 2206MY2206U20004929 | 97 - NTUZUMA TO VERULAM | | |
| | WITHIN NTUZUMA TOW M25 LEFT INTO R102 F | VNSHIP ALONG ITHENDELE DRIVE LEFT IN | TO NTUZUMA ACCE | OPPING CENTRE ALONG ANY OF THE INNER CIRCLE ROUTES SS ROAD RIGHT INTO KWAMASHU HIGHWAY (M25) ALONG THE NTO WICK STREET LEFT INTO IRELAND STREET AND PROCEED T |
| | | JTE ABOVE INTO NTUZUMA ACCESS ROAE M AS PER THE ABOVE ROUTE. |) INTO INDUSTRIAL | PARK ROAD LEFT INTO PHOENIX HIGHWAY LEFT INTO R102 AND |
| | DESTRUCTION NO DIO | KING UP OF PASSENGERS ON PHOENIX HI | | |



GAZETTE

LGKZNG46-2024-FEB

REGION: ALL

12.6 21004R2206MY00049299 - DURBAN TO NTUZUMA

FROM SOLDIER'S WAY TAXI RANK RIGHT INTO FIELD STREET INTO ALBERT STREET INTO UMGENI ROAD INTO NORTH COAST ROAD INTO KWAMASHU HIGHWAY (M25) LEFT INTO NTUZUMA ACCESS ROAD ALONG NTUZUMA ACCESS ROAD RIGHT INTO ITHENDELE DRIVE AND PROCEED TO NTUZUMA ALONG ANY OF THE INNER CIRLE ROUTES WITHIN NTUZUMA.

FROM CENTENARY ROAD TAXI RANK RIGHT INTO MARKET ROAD LEFT INTO ALICE STREET LEFT INTO ALBERT STREET INTO UMGENI ROAD INTO NORTH COAST ROAD INTO KWAMASHU HIGHWAY (M25) AND PROCEED TO THE END POINT ALONG ROUTES IN 5.1 ABOVE.

FROM SOLDIER'S WAY TAXI RANK RIGHT INTO FIELD STREET LEFT INTO LEOPOLD STREET INTO CANONGATE ROAD OR FROM CENTENARY ROAD TAXI RANK RIGHT INTO MARKET ROAD RIGHT INTO LEOPOLD STREET INTO CANONGATE ROAD INTO THE WESTERN FREEWAY (N3) INTO THE N2 LEFT INTO KWAMASHU HIGHWAY (M25) AND PROCEED TO THE END POINT ALONG ROUTES IN 5.1 ABOVE.

| | Depart Transp | | | GAZETTE LGKZNG46-2024-FEB REGION: ALL |
|------|---|---|---|--|
| 1) | Application Number: APF | 20170275 | 2) | Gazette Number: LGKZNG46-2024-FEB |
| 3) | Applicant: IM MHLUNGU ID NO. 7903075453082 Association: HLAHLINDL | ELA TAXI ASSOCIATION | 4) | Applicant Address: P.O BOX 1767 EMONDLO |
| 5) | Existing Licence Holder: ID NO. NOT APPLICABLE | | 6) | 3105 Existing Licence Holder Address: NOT APPLICABLE |
| 7) | Type of application: NEW | / OPERATING LICENCE | 8) | Operating Licence Number: NOTAVAILABLE |
| 9) | Vehicle Type: MINIBUS | | 10) | 1 X 15 (SEATED) + 0 (STANDING) |
| 11) | Region: ZULULAND | | , | |
| 12.2 | TAKE R34, PASS UTRECH STANDERTON, TURN RIGH N3 AND PROCEED TO JOH 2207XJ2202BQ10054640 - N | T, UNTIL YOU REACH N11, TURN RIGHT TO VO HT USING P4/4 TO N3 TO HEIDELBERG, TURN T IANNESBURG TAXI RANK, OFF LOAD AND PICK WVUNYANE TO NEWCASTLE | LKSRUST, U TO VOSLOOI (UP AND RE | |
| | R34, AND PASS UTRECHT, | | TURN LEFT | HE INTERSECTION OF NQUTU TO BLOOD RIVER, PROCEED ALONG INTO N11 TURN LEFT SHORTLY AND TURN RIGHT INTO R84 INTO IME ROUTE. |
| 12.3 | VRYHEID INTO R34 AND P. R23 INTO STANGER AND F | ANK, JOIN P199 AT THE STOP SIGN, TURN RIGI ASS MELMOTH, TURN RIGHT INTO R34, PASS I | MELMOTH I P BALLITO, I | 258 AND PASS MONDLO, TURN RIGHT INTO R14 AND PASS ITO R32 AND PASS ESHOWE INTO R20, PASS GINGINDLOVU INTO NTO UMGENI ROAD, PASS DURBAN STATION INTO SOLDIERS WAY, N ALONG THE SAME ROUTE. |
| 12.4 | 2207XJ2207BP10054641 - N | IVUNYANE TO DUNDEE | | |
| | PASS GRACE INTO P54, TU | | | 258, TURN RIGHT MONDLO, AND PROCEED AND PASS NKANDE EE TAXI RANK AND PROCEED TO, TURN TO THE RANK, OFF LOAD |
| 12.5 | 2207XJ2207GY10054642 - 1 | MVUNYANE TO NQUTU | | |
| | | ANK JOIN P199, AT THE INTERSECTION, TURN ASSENGERS AND RETURN ALONG THE SAME | | P258 INTO R9, TURN LEFT AND PROCEED TO NQUTU TAXI RANK, |
| 12.6 | 2207XJ2207J510054638 - N | IVUNYANE TO VRYHEID | | |
| | REACH EMONDLO, AT THE INTO CHURCH STREET, AI | E FOUR WAY STOP, TURN RIGHT AT GOBINSIN ND PROCEED INTO THE VRYHEID PLAZA TAXI | IBI ROAD, TI | T P258 WHICH IS MONDLO, NOUTU ROAD, TURN RIGHT UNTIL YOU JRN LEFT R14 TO VRYHEID INTO VRYHEID ROAD, INTO R34, TURN UP AND RETURN, |
| 12.7 | UTRECHT, TURN RIGHT TO HEIDELBERG PROCEED O | RANK JOIN P199 BECOMING P258 PROCEED AI O N11 PROCEED PASS VOLKSRUST USING R2: N N3 PASS VOSLOORUS PROCEED AND TAKE | 3 CONTINUE REFINERY | GHT TO JOIN BLOODRIVER ROAD, CROSS R33 AND JOIN R34 PASS PASS STANDERTON PASS BALFOUR TURN RIGHT TO JOIN N3 IN ROAD OFFRAMP JOIN ALBANY ROAD ,TURN LEFT TO JOIN JACK (PASSENGERS AND RETURN TO MVUNYANE TAXI RANK. |

| | | transport Department: Transport Province of KwaZulu-Natal | | GAZETTE LGKZNG46-2024-FEB REGION: ALL |
|-----------|--|--|-----------------------------------|--|
| 1) | Application Nun | nber: APP0170266 | 2) | Gazette Number: LGKZNG46-2024-FEB |
| 3) | Applicant: IM MI ID NO. 79030754 Association: HL | | 4) | Applicant Address: P.O BOX 1767 EMONDLO |
| 5) | Existing Licence ID NO. NOT APF | e Holder: NOT APPLICABLE 'LICABLE | 6) | 3105 Existing Licence Holder Address: NOT APPLICABLE |
| 7) | Type of applicat | ion: NEW OPERATING LICENCE | 8) | Operating Licence Number: NOTAVAILABLE |
| 9) | Vehicle Type: M | INIBUS | 10) | 1 X 15 (SEATED) + 0 (STANDING) |
| 11) | Region: ZULULA | AND | | |
| , 12.1 | 2207W31205GJ1 | 0054643 - MVUNYANE TO JOHANNESBURG | | |
| | TAKE R34, PASS STANDERTON, 1 | UTRECHT, UNTIL YOU REACH N11, TURN RIGHT TO | VOLKSRUST, U RN TO VOSLOO | NQUTU, BLOODRIVER ROAD, TURN RIGHT AND PASS BLOODRIVER SING R23, CONTINUE ON P4/6, THAT BECOMES P4/5, CONTINUE RUS TAXI RANK, OFF LOAD PASSENGERS AND PROCEED ALONG ETURN ALONG THE SAME ROUTE. |
| 12.2 | FROM MVUNYAI R34, AND PASS | 0054640 - MVUNYANE TO NEWCASTLE NE TAXI RANK, JOIN P199, TURN LEFT INTO P258 TO UTRECHT, TURN LEFT INTO R37, INTO OSIZWENI RC PROCEED TO NEWCASTLE TAXI RANK AND RETURI | DAD, TURN LEFT | HE INTERSECTION OF NQUTU TO BLOOD RIVER, PROCEED ALONG INTO N11 TURN LEFT SHORTLY AND TURN RIGHT INTO R84 INTO AME ROUTE. |
| 12.3 | FROM MNUVYAI VRYHEID INTO F R23 INTO STANO | R34 AND PASS MELMOTH, TURN RIGHT INTO R34, PA | ASS MELMOTH II RAMP BALLITO, I | 258 AND PASS MONDLO, TURN RIGHT INTO R14 AND PASS NTO R32 AND PASS ESHOWE INTO R20, PASS GINGINDLOVU INTO NTO UMGENI ROAD, PASS DURBAN STATION INTO SOLDIERS WAY, N ALONG THE SAME ROUTE. |
| 12.4 | 2207XJ2207BP10 | 0054641 - MVUNYANE TO DUNDEE | | |
| | PASS GRACE IN | | | 258, TURN RIGHT MONDLO, AND PROCEED AND PASS NKANDE EE TAXI RANK AND PROCEED TO, TURN TO THE RANK, OFF LOAD |
| 12.5 | 2207XJ2207GY1 | 0054642 - MVUNYANE TO NQUTU | | |
| | | NE TAXI RANK JOIN P199, AT THE INTERSECTION, TU PICK UP PASSENGERS AND RETURN ALONG THE S/ | | P258 INTO R9, TURN LEFT AND PROCEED TO NQUTU TAXI RANK, |
| 12.6 | 2207XJ2207J510 | 054638 - MVUNYANE TO VRYHEID | | |
| | REACH EMONDI | | SIMBI ROAD, T | T P258 WHICH IS MONDLO, NQUTU ROAD, TURN RIGHT UNTIL YOU JRN LEFT R14 TO VRYHEID INTO VRYHEID ROAD, INTO R34, TURN UP AND RETURN, |
| 12.7 | FROM MNVUNY UTRECHT, TURN HEIDELBERG PR | N RIGHT TO N11 PROCEED PASS VOLKSRUST USING ROCEED ON N3 PASS VOSLOORUS PROCEED AND T | AKE REFINERY | GHT TO JOIN BLOODRIVER ROAD, CROSS R33 AND JOIN R34 PASS PASS STANDERTON PASS BALFOUR TURN RIGHT TO JOIN R3 IN ROAD OFFRAMP JOIN ALBANY ROAD ,TURN LEFT TO JOIN JACK (PASSENGERS AND RETURN TO MVUNYANE TAXI RANK. |

| 2 | Image: style="text-align: center;">transport Department: Transport Province of KwaZulu-Natal | | GAZETTE LGKZNG46-2024-FEB REGION: ALL | | |
|-----|--|--------------|--|--|--|
|) | Application Number: APP0170130 | 2) | Gazette Number: LGKZNG46-2024-FEB | | |
| 5) | Applicant: N SINGH ID NO. 6805185272081 Association: NORTHERN SUBURBS TAXI ASSOCIATION | 4) | Applicant Address: 35 SILVER ROAD PIETERMARITZBURG 3201 | | |
| 5) | Existing Licence Holder: JJ MUNGAL ID NO. 7511145116082 | 6) | Existing Licence Holder Address: 23 EXECUTIVE DRIVE ORIENT HEIGHTS PIETERMARITZBURG 3201 | | |
| 7) | Type of application: NORMAL TRANSFER | 8) | Operating Licence Number: LGKZN0403000599 | | |
|)) | Vehicle Type: MINIBUS | 10) | 1 X 15 (SEATED) + 0 (STANDING) | | |
| 1) | Region: UMGUNGUNDLOVU | | | | |
| 2.1 | 22068T22068T00053102 - NORTHDALE NO.1 - DUNVERIA TO FREEDO | M SQUARE TEF | RMINAL | | |
| | INBOUND: BOMBAY / REGINA TERMINUS – IN BOMBAY (KPR0004) TO | FREEDOM SQ | JARE TERMINAL NO- CHURCH (KPC0001). | | |
| | FROM BOMBAY, REGINA, SPRINGVALE, BOMBAY, CHOTA MOTALA (OLD GREYTOWN), BHAMBAHTHA (GREYTOWN), CHURCH. | | | | |
| | OUTBOUND: FREEDOM SQUARE TERMINAL NO. OFF CHURCH (KPC0001) TO BOMBAY / REGINA TERMINUS – IN BOMBAY (KPC0001). | | | | |
| | FROM OLD MARKET, LANGALIBALELE (LONGMARKET), MURPHY, CHURCH, BOMBAY, SPRINGVALE, REGINA, BOMBAY. | | | | |
| | ALTERNATIVE ROUTING. | | | | |
| | OUTBOUND: A. CHURCH, GREYTOWN, OLD GREYTOWN, BOMBAY, SPRINGVALE, REGINA, BOMBAY. | | | | |
| | RESTRICTIONS. | | | | |
| | ONLY OFF-LOADING OF PASSENGERS IS PERMITTED ALONG GREYT ORHRTMANN ROAD FROM MANNING AVENUE TO ECHO ROAD. SECONDARY ROUTES: ALLANDALE : KHAN – OLD GREYTOWN AMOD : KARACHI – OLD GREYTOWN ARTHUR BAJJOO : ALLANDALE – NAIDOO BOMBAY : BOMBAY/REGINA TERMINUS – SPRINGVALE BOSHOFF : CHURCH – LOOP BUTTERFLY DECCAN : DEHLI – OLD GREYTOWN DEHLI EAST : CHURCH – LOOP FAILSWORTH GINGER : OLD GREYTOWN – MANCHESTER KARACHI KHAN : ALLANDALE _ OLD GREYTOWN KITTY BOYD LONGMARKET : EAST – MURPHY LOOP: BOSHOP -EAST MANCHESTER MANNING : BOSHOP – OHRTMAN MATTISON NAIDOO : KHAN – OLD GREYTOWN OHRTHMANN : GREYTOWN – MANNING OTTOS BLUFF : GREYTOWN – MANNING OTTOS BLUFF : GREYTOWN – ROYSTON PASTORAL : BOMBAY – BOMBAY ROYED - LONG BEYTOWN PASTORAL : BOMAY – BOMBAY ROYED - KARACHI ROYSTON : MANNING ROSEDALE SIRKHOD : KITTY BOYD – OLD GREYTOWN TRICHY : KARACHI – OLD GREYTOWN ROAD | OWN ROAD FF | ROM MANCHESTER ROAD TO OLD GREYTOWN ROAD, AND IN | | |

| | transport Department: Transport Province of KwaZulu-Natal | | GAZETTE LGKZNG46-2024-FEB REGION: ALL | |
|------|---|--|--|--|
| 1) | Application Number: APP0170206 | 2) | Gazette Number: LGKZNG46-2024-FEB | |
| 3) | Applicant: TL MWELI ID NO. 5609195438083 Association: EDENDALE ESIGODINI TAXI ASSOCIATION | 4) | Applicant Address: 30 OPPERMAN ROAD PIETERMARITZBURG 3201 | |
| 5) | Existing Licence Holder: NOT APPLICABLE ID NO. NOT APPLICABLE | 6) | Existing Licence Holder Address: NOT APPLICABLE | |
| 7) | Type of application: NEW OPERATING LICENCE | 8) | Operating Licence Number: LGKZN0403002627 | |
| 9) | Vehicle Type: MINIBUS TAXI | 10) | 1 X 9-16 (SEATED) + 0 (STANDING) | |
| 11) | Region: UMGUNGUNDLOVU | - | | |
| 12.2 | ESIGODINI ROUTE FROM ESIGODINI TERMINUS THROUGH GEORGETOWN ROAD 6 * LEFT INTO RETIEF STREET TO DESTINATION AT RETEIF STREET FROM DESTINATION ALONG PIETERMARITZ STREET LEFT INTO N ROAD 7 THROUGH GEORGETOWN ROAD 6 TO ESIGODENI TERM 22069B2100H300049115 - EDENDALE TO PIETERMARITZBURG | TERMINAL. WEST STREET RIG | AD 7 INTO EDENDALE ROAD RIGHT INTO LONGMARKET STREET HT INTO LOOP STREET LEFT INTO EDENDALE ROAD TO MUNICIPAL | |
| | | ET TO DESTINATION STREET. RIGHT INT | | |
| 12.3 | 2206952100H300049117 - EDENDALE TO PIETERMARITZBURG ENHLAZATSHE ROUTE FROM TERMINUS AT ENHLAZATSHE THROUGH GEORGETOWN ROAD 5 TO MUNICIPAL ROAD 7 LEFT INTO EDENDALE ROAD RIGHT AT LONGMARKET STREET LEFT AT RETIEF STREET LEFT AT PIETERMARITZ STREET TO DESTINATION POINT AT ASMALLS CAR PARK OFF PIETERMARITZ STREET. FROM DESTINATION ALONG PIETERMARITZ STREET LEFT INTO WEST STREET RIGHT AT LOOP STREET LEFT AT EDENDALE ROAD TO MUNICIPAL ROAD 7 THROUGH GEORGETOWN ROAD 5 TO ENHLAZATSHE TERMINUS. | | | |
| 12.4 | 22069B22069B00049513 - CHARTER SERVICE FROM EDENDALE TAXI RANK TO POINTS WITHIN THE PROVINCE ROUTE. | OF KWAZULU-NAT | AL ONLY. NO PICKING UP OR SETTING DOWN OF PASSENGERS EN | |
| 12.5 | ROUTE. 2206952100H300049113 - SMERO TO PIETERMARITZBURG SMERO ROUTE FROM SMERO TERMINUS AT WATERWORKS THROUGH GEORGETOWN ROADS, 9, 8, 6 TURN RIGHT TO MUNICIPAL ROAD 7 TO EDENDALE ROAD RIGHT AT LONGMARKET STREET LEFT AT RETIEF STREET LEFT AT PIETERMARITZ STREET TO DESTINATION AT ASMAL'S CAR PARK OFF PIETERMARITZ STREET FROM DESTINATION ALONG PIETERMARITZ STREET LEFT INTO WEST STREET RIGHT AT LOOP STREET LEFT INTO EDENDALE ROAD TO MUNICIPAL ROAD 7 GEORGETOWN ROADS 6, 8, & 9 TO SMERO TERMINUS AT WATERWORKS. | | | |

| | transport Department: Transport Province of KwaZulu-Natal | | GAZETTE LGKZNG46-2024-FEB REGION: ALL | | |
|-----|---|----------|---|--|--|
| 1) | Application Number: APP0170235 | 2) | Gazette Number: LGKZNG46-2024-FEB | | |
| 3) | Applicant: CD TOMLINSON ID NO. 6810125220083 Association: GREYS CHASEVALLEY WOODLANDS TAXI ASSOCIATION | 4) | Applicant Address: 6 MULBERRY ROAD WOODLANDS PMB 3201 | | |
| 5) | Existing Licence Holder: NOT APPLICABLE ID NO. NOT APPLICABLE | 6) | Existing Licence Holder Address: NOT APPLICABLE | | |
| 7) | Type of application: NEW OPERATING LICENCE | 8) | Operating Licence Number: NOTAVAILABLE | | |
| 9) | Vehicle Type: MINIBUS | 10) | 1 X 13 (SEATED) + 0 (STANDING) | | |
| 11) | Region: UMGUNGUNDLOVU | | | | |
| | INBOUND FROM : WOODLANDS TERMINUS - COMMUNITY HALL ROAD (KPR0122) TO MARKET STREET - ADJACENT LIBRARY(KPC0009). COMMUNITY HALL, CEDAR, OTTOS BLUFF, CHOTA MOTALA (OLD GREYT (GREYTOWN), CHURCH. OUTBOUND FROM: FREEDOM SQUARE TERMINAL NO.2 OFF CHURCH (KPC0001) OLD LANGALIBALELE (LONGMARKET) MURPHY, CHURCH , BHAMBATHA (GREY ALTERNATE ROUTINGS: | OWN ROAI | D) TO NORTHDALE HOSPITAL, BHAMBHATHA | | |
| | INBOUND: A. COMMUNITY HALL,CAMPHOR OTTOS BLUFF,SITE 11,RETURN TO OTTOSBLUFF,CHOTA MOTALA(OLD GREYTOWN) TO NORTHDALE HOSPITALBHAMBATHA(GREYTOWN),CHURCH. B. COMMUNITY HALL, CEDAR,OTTOS BLUFF, ROYSTON, MAANING, MASUKLWANA(EAST)CHURCH C. COMMUNITY HALL, CEDAR, OTTOS BLUFF, ROYSTON, MAANING JABU NDLOVU (LOOP) RETIEF, CHURCH D. COMMUNITY HALL, CEDAR OTTOS BLUFF, ROYSTON MANNING JABU NDLOVU (LOOP) BOSHOFF, CHURCH. OUTBOUND: A. OLD MARKET, LANGALIBALELE (LONGMARKET) MASUKWANA STREET (EAST)MANNING ROYSTON OTTOS BLUFF,CEDAR, MELSETTER, COMMUNI HALL B. OLD MARKET, LANGALIBALELE (LONGMARKET),MASUKWANA STREET (EAST, MANNING ROYSTON OTTOS BLUFF SITE 11,RETURN TO OTTOS BLU CAMPHOR, COMMUNITY HALL. RESTRICTION: | | | | |
| | BETWEEN OTTOS BLUFF ROAD AND NORTHDALE HOSPITAL, ONLY OFF - | LOADING | OF PASSENGERS IS PERMITTED. | | |

| | | transport Department: Transport Province of KwaZulu-Natal | | GAZETTE LGKZNG46-2024-FEB REGION: ALL |
|------|---|--|---------------------------------------|--|
| 1) | Application Num | nber: APP0170156 | 2) | Gazette Number: LGKZNG46-2024-FEB |
| 3) | Applicant: GM K ID NO. 73061607 Association: SIZ | | 4) | Applicant Address: P O BOX 1557 NEWCASTLE 2952 |
| 5) | Existing Licence ID NO. 55092453 | e Holder: S.W. NTOMBELA 001085 | 6) | Existing Licence Holder Address: PO BOX 15571 NEWCASTLE 2940 |
| 7) | Type of applicat LICENCE | ion: DECEASED TRANSFER AND NEW OPERATING | 8) | Operating Licence Number: LGKZN0103000633 |
| 9) | Vehicle Type: M | INIBUS | 10) | 1 X 15 (SEATED) + 0 (STANDING) |
| 11) | Region: AMAJUE | ЗА | | |
| 12.1 | FROM NEWCAST P354T,INTO N11 | 0047494 - NEWCASTLE TO ERMELO TLE TERMINUS TAXI RANK, INTO VOORTREKAAR, TURN LEF 4, PASS CHARLESTOWN, PASS VOLKRUST, PASS AMERSF(JELO TAXI RANK | T INTO ORT EN | KIRKLAND STREET, TURN LEFT INTO ALLEN STREET, INTO IR WITH N11 ROAD TO ERMELO WITH KERK STREET AND TURN |
| 12.2 | FROM NEWCAST UNTIL PIENAAR PASS GREYLING RIGHT TO DEVIL RETURN JOUNE DEPART FROM | STREET, TURN LEFT TO ALLEN STREET, TURN LEFT TO N1 SSTRAD, BALFOUR, TURN RIGHT INTO N3, TURN INTO M2, C LIERS, TURN LEFT INTO WANDERERS, INTO PARK CITY RAI Y | 1 TO R23 DFF TO H NK. N STRE | STREET, TURN LEFT TO ALLEN STREET, TURN LEFT TO N11 TO R23 3 UNTIL PIENAAR STREET IN VOLKRUST TURN LEFT INTO R23, 1ARROW, INTO ANDERSON, TURN RIGHT TO RISSIK STREET, TURN ET, TURN RIGHT INTO COMMISSIONER STREET, TURN LEFT INTO TE. |
| 12.3 | FROM NEWCAST ALLEN STREET, PASS VUKUZAKI | TURN LEFT TO N11, PASS CHARLESTORM, INTO LANGSNEI HE TOWNSHIP INTO VAN REBECK STREET AT WAKKERSTR | K STREE OOM, TL | IKKER STREET, TURN LEFT TO KIRKLAND STREET, TURN LEFT TO ET AT VOLKRUST, TURN RIGHT AT DE KOCK STREET INTO R543, INN LEFT TO KRUGER STREET INTO R543, PASS DURKERS DORP TURN LEFT INTO WESTEND STREET, INTO PIET RETIEF TAXI RANK. |
| 12.4 | FROM SIZWE TA VOLKRUS UNTIL SPRINGS INTO S EN ROUTE ON F | PIENAAR STREET, THEN LEFT INTO R23 AGAIN PASSING G | REYLIN | ITO KIRKLAND STREET LEFT INTO ALLEN STREET INTO N11 R23 GSTAD, TURN RIGHT INTO R51 PASSING BALFOUR NIGEL UP TO FER CENTRE AND RETURN ON THE SAME ROUTE.NO PICKING UP |

| | transport Department: Transport Province of KwaZulu-Natal | | GAZETTE LGKZNG46-2024-FEB REGION: ALL |
|------|---|---------------------------------|---|
| 1) | Application Number: APP0170160 | 2) | Gazette Number: LGKZNG46-2024-FEB |
| 3) | Applicant: NP MABASO ID NO. 6304120667084 Association: BERGVILLE TAXI ASSOCIATION | 4) | Applicant Address: PO BOX 397 BERGVILLE |
| 5) | Existing Licence Holder: NOT APPLICABLE ID NO. NOT APPLICABLE | 6) | 3350 Existing Licence Holder Address: NOT APPLICABLE |
| 7) | Type of application: NEW OPERATING LICENCE | 8) | Operating Licence Number: LGKZN0303000055 |
| 9) | Vehicle Type: MINIBUS | 10) | 1 X 15 (SEATED) + 0 (STANDING) |
| 11) | Region: UTHUKELA | | |
| 12.1 | 21001911008Z10047652 - BERGVILLE TO JOHANNESBURG FROM BERGVILLE TAXI RANK, STRAIGHT WITH HIGH STREET, TURN L KINGSWAY, AND TURN RIGHT TO P340. TURN RIGHT TO R74, TURN RI TO UNDERSON STREET, RIGHT TO VON WILLEG, TURN LEFT TO JEPF STRAIGHT TO PARK CITY TAXI RANK IN JOHANNESBURG AND DIRECT | IGHT TO N5, TU PE STREET,RIG | JRN LEFT N3, STRAIGHT JOIN M2, LEFT TO HORROW ROAD, LEFT HT INTO RISSIK STREET, TURN RIGHT TO DEVILLIERS STREET, |

| Ż | transport Department: | | GAZETTE LGKZNG46-2024-FEB |
|-----------|---|--|---|
| 4 | Transport Province of KwaZulu-Natal | | REGION: ALL |
| 1) | Application Number: APP0170310 | 2) | Gazette Number: LGKZNG46-2024-FEB |
| 3) | Applicant: NE MALIMELA ID NO. 7809080563080 Association: PMBURG LONG DISTANCE TAXI ASSOCIATION | 4) | Applicant Address: P O BOX 240 WARTBURG 3233 |
| 5) | Existing Licence Holder: SM MALIMELA ID NO. 7004025920088 | 6) | Existing Licence Holder Address: 10 THE OLIVERS 150 PIETERMARITZBURG STREET PIETERMARIZBURG 3201 |
| 7) | Type of application: DECEASED TRANSFER | 8) | Operating Licence Number: LGKZN0403001473 |
| 9) 11) | Vehicle Type: MINIBUS Region: UMGUNGUNDLOVU | 10) | 1 X 15 (SEATED) + 0 (STANDING) |
| , 12.1 | 2100GG2207XJ10049536 - PIETERMARITZBURG - EMPANGENI (ASSOC | IATION RESTR | ICTION: MAXIMUM 6 VEHICLES PER DAY) |
| | OUTBOUND ROUTE: FROM CHURCH ST RANK NO. 3 INTO OLD MARKE ALBERT LUTHULI ST, INTO ALAN PATON ST ONTO N3, ONTO N2 TAKE EMPANGENI. INBOUND ROUTE: FROM APPROVED TAXI RANK AT EMPANGENI DIRE RD (OLD GREYTOWN RD), INTO CHURCH ST, RIGHT INTO EAST ST, LE RIGHT INTO OTTO ST, LEFT INTO PIETERMARITZ ST, LEFT INTO PINE | OFF RAMP AT | MAIN RD (R34) EMPANGENI TO APPROVED TAXI RANK AT AIN RD (R34) ONTO N2 ONTO N3 TAKE OFF RAMP AT BHAMBATHA ERMARITZ ST LEFT INTO BOSHOFF ST RIGHT INTO CHURCH ST, |
| 12.2 | INTO OLD MARKET TO CHURCH ST RANK NO 3. 2100GG2100HE10049538 - PIETERMARITZBURG - PORT SHEPSTONE (| ASSOCIATION | |
| 12.3 | FROM CHURCH ST RANK NO. 3 INTO OLD MARKET ST, INTO HENRIET INTO ALAN PATON ST ONTO N3, ONTO N2 SOUTH BOUND, TAKE OFF SHEPSTONE, NO PICK UP AND RETURN TO PIETERMARITZBURG EMI INBOUND ROUTE: FROM APPROVED TAXI RANK IN PORT SHEPSTONI N3, TAKE OFF RAMP AT BHAMBATHA RD (OLD GREYTOWN RD), INTO BOSHOFF ST RIGHT INTO CHURCH ST, RIGHT INTO OTTO ST, LEFT IN WEST ST, LEFT INTO LANGALIBALELE ST, INTO OLD MARKET TO CHU | RAMP AT ORIE PTY. E NO PICK UP (CHURCH ST, F ITO PIETERMA IRCH ST RANK | 3I TOLL PLAZA ONTO MAIN RD TO APPROVED TAXI RANK IN PORT DNTO MAIN RD TO N2 NORTH BOUND AT ORIBI TOLL PLAZA, ONTO RIGHT INTO EAST ST, LEFT INTO PIETERMARITZ ST LEFT INTO RITZ ST, LEFT INTO PINE ST, LEFT INTO CHURCH ST, RIGHT INTO NO 3. |
| 12.3 | 2100GG2209WC10049539 - PIETERMARITZBURG - ISIPINGO (ASSOCIA OUTBOUND ROUTE: FROM CHURCH ST RANK NO. 3 INTO OLD MARKET ST, INTO HENRIET INTO ALAN PATON ST ONTO N3, ONTO N2 SOUTH BOUND, TAKE OFF INBOUND ROUTE: FROM APPROVED TAXI RANK AT ISIPINGO ONTO P BHAMBATHA RD (OLD GREYTOWN RD), INTO CHURCH ST, RIGHT INTI INTO CHURCH ST, RIGHT INTO OTTO ST, LEFT INTO PIETERMARITZ S LANGALIBALELE ST, INTO OLD MARKET TO CHURCH ST RANK NO 3. | TA ST, RIGHT AMP AT R102 F ROSPECTON F O EAST ST, LE | INTO JABU NDLOVU ST, LEFT INTO CHIEF ALBERT LUTHULI ST, PROSPECTON RD, TO APPROVED TAXI RANK AT ISIPINGO. ROAD ONTO N2 NORTH BOUND, ONTO N3, TAKE OFF RAMP AT FT INTO PIETERMARITZ ST INTO LEFT INTO BOSHOFF ST RIGHT |
| 12.4 | 2100GG21009Z10049540 - PIETERMARITZBURG - KOKSTAD (ASSOCIA | TION LIMIT: MA | XIMUM 15 VEHICLES PER DAY) |
| | OUTBOUND ROUTE: FROM CHURCH ST RANK NO. 3 INTO OLD MARKE ALBERT LUTHULI ST, INTO ALAN PATON ST, LEFT INTO ALEXANDRA F RANK IN KOKSTAD. INBOUND ROUTE: FROM APPROVED TAXI RANK IN KOKSTAD ONTO N INTO CAMPS DRIFT RD, RIGHT ONTO EDENDALE RD, RIGHT INTO CHU RETIEF ST, LEFT INTO CHURCH ST TO CHURCH ST RANK NO 3. | RD, ONTO RICH | IMOND RD ONTO R56, N2 SOUTH BOUND, TO APPROVED TAXI ND, ONTO R 56 ONTO RICHMOND RD, INTO ALEXANDRA RD, LEFT |
| 12.5 | 2100GG3100LL10049541 - PIETERMARITZBURG - UMZIMKHULU (ASSO | CIATION LIMIT | MAXIMUM 8 VEHICLES PER DAY) |
| | OUTBOUND ROUTE: FROM CHURCH ST RANK NO. 3 INTO OLD MARKET ST, INTO HENRIET INTO ALAN PATON ST, LEFT INTO ALEXANDRA RD, ONTO RICHMOND INBOUND ROUTE: FROM APPROVED TAXI RANK AT UMZIMKHULU ON RD, RIGHT ONTO EDENDALE RD, RIGHT INTO CHURCH ST, RIGHT INT CHURCH ST TO CHURCH ST RANK NO 3. | TA ST, RIGHT RD ONTO R56 TO R 56 ONTO | INTO JABU NDLOVU ST, LEFT INTO CHIEF ALBERT LUTHULI ST, TO APPROVED TAXI RANK AT UMZIMKHULU. RICHMOND RD, INTO ALEXANDRA RD, LEFT INTO CAMPS DRIFT |
| 12.6 | 2100GG2100F510049544 - PIETERMARITZBURG - NEWCASTLE (ASSOC FROM CHURCH ST RANK NO 1. ONTO CHURCH ST, RIGHT INTO WEST RD ONTO N3 NORTH BOUND ONTO N11 TO APPROVED TAXI RANK AT INBOUND ROUTE: FROM APPROVED TAXI RANK AT NEWCASTLE ONT (GREYTOWN RD), INTO CHURCH ST, RIGHT INTO OTTO ST, LEFT INTO | ST, RIGHT IN NEWCASTLE. | TO VICTORIA RD, LEFT INTO CHATTERTON RD, INTO TOWN BUSH |
| 12.7 | 2100GG2100BF10049545 - PIETERMARITZBURG - LADYSMITH (ASSOC | IATION LIMIT: 1 | 5 VEHICLES PER DAY) |
| | OUTBOUND ROUTE: FROM CHURCH ST RANK NO 1. ONTO CHURCH S INTO TOWN BUSH RD ONTO N3 NORTH BOUND ONTO N11 TO APPRO INBOUND ROUTE: FROM APPROVED TAXI RANK AT LADYSMITH ONTO (GREYTOWN RD), INTO CHURCH ST, RIGHT INTO OTTO ST, LEFT INTO | VED TAXI RAN 0 N11 ONTO N3 | K AT LADYSMITH. 3 SOUTH BOUND, ONTO OFF RAMP AT BHAMBATHA RD |
| | 2100GG2100BF10049546 - PIETERMARITZBURG - ESTCOURT (ASSOCI | ATION LIMIT: 1 | 1 VEHICLES PER DAY) |
| 12.8 | | | |

| | | transport | | GAZETTE |
|-------|---|--|--|--|
| 22 | | Department: | | LGKZNG46-2024-FEB |
| | | Transport | | REGION: ALL |
| | Statemer State | Province of KwaZulu-Natal | | REGION: ALL |
| 12.9 | 2100GG2100191 | 0049547 - PIETERMARITZBURG - BERGVILLE | E (ASSOCIATION LIMIT: MAXIMUM 6 VEHICLE | S PER DAY) |
| | | SH RD ONTO N3 NORTH BOUND, ONTO R74 | CHURCH ST, RIGHT INTO WEST ST, RIGHT IN TO APPROVED TAXI RANK AT BERGVILLE, N | NTO VICTORIA RD, LEFT INTO CHATTERTON RD, IO PICK UP AND RETURN TO |
| | INBOUND ROUT (GREYTOWN RE | E: FROM APPROVED TAXI RANK AT BERGV)), INTO CHURCH ST, RIGHT INTO OTTO ST, | ILLE NO PICK UP ONTO R74 ONTO N3 SOUTH LEFT INTO PIETERMARITZ ST, INTO PINE ST | H BOUND ONTO OFF RAMP AT BHAMBATHA RD TO CHURCH ST RANK NO 1. |
| 12.10 | 2100GG2100LP1 | .0049550 - PIETERMARITZBURG - UNDERBEI | RG VIA BULWER (ASSOCIATION LIMIT: MAXIN | MUM 12 VEHICLES PER DAY) |
| | | | ITO CHURCH ST, LEFT ONTO KEAT ST, INTO E ON R617 TO APPROVED TAXI RANK IN UNI | EDENDALE RD INTO MR 7, LEFT INTO R 617 DERBURG. |
| | BULWER TAXI F | | R7 INTO EDENDALE RD, RIGHT INTO CHURC | K AT BULWER. NO DROP OFF, ONLY PICK UP AT CH ST, LEFT INTO EAST ST, LEFT INTO |
| 12.11 | 2100GG2100D51 | 0049551 - PIETERMARITZBURG - MATATIEL | E (ASSOCIATION LIMIT: MAXIMUM 20 VEHICL | ES PER DAY) |
| | RD, INTO RICHN INBOUND ROUT CAMPS DRIFT F | ST RANK NO. 2 ONTO CHURCH ST, LEFT IN MOND RD, INTO R 56 INTO N2 BACK ONTO R TE: FROM APPROVED TAXI RANK AT MATATI D, RIGHT INTO EDENDALE RD, RIGHT INTO | 56 TO APPROVED TAXI RANK AT MATATIELE ELE ONTO R 56 ONTO N2 ONTOR 56 INTO RI | ICHMOND RD, INTO ALEXANDRA RD, LEFT INTO TO LANGILEBALELE LEFT INTO OLD MARKET |
| 12.12 | 2100GG22068T0 | 0049557 - PIETERMARITZBURG - NEW HANC | OVER (ASSOCIATION LIMIT: MAXIMUM 10 VEH | HICLES PER DAY) |
| | | | O ONTO R33 TO APPROVED TAXI RANK AT NI | EW HANOVER, NO PICK UP OF PASSENGERS |
| | | | NOVER NO PICK UP PASSENGERS ONTO R3 ITO EAST ST, RIGHT INTO CHURCH ST, INTO | 33 ONTO BHAMBATHA RD INTO CHURCH ST,) BHAMBATHA RD TO DORPSPRUIT TAXI |
| 12.13 | 2100GG2100E71 | 0049559 - PIETERMARITZBURG - MOOI RIVE | R (ASSOCIATION LIMIT: MAXIMUM 10 VEHIC | LES PER DAY) |
| | OUTBOUND RO | UTE: FROM DORPSRUIT TAXI TERMINAL ON | TO BHAMBATHA RD ONTO N3 NORTHBOUNI | D TO APPROVED TAXI RANK AT MOOI RIVER. |
| | LEFT INTO PIET | E: FROM APPROVED TAXI RANK AT MOOI R ERMARITZ ST, LEFT INTO PINE ST, LEFT INT URCH ST TO DORPSPRUIT TAXI TERMINAL. | IVER ONTO N3 SOUTHBOUND TO BHAMBAT TO CHURCH ST, RIGHT INTO WEST ST, LEFT | HA RD INTO CHURCH ST, RIGHT INTO OTTO ST, INTO LANGALIBALELE ST LEFT INTO EAST ST, |
| 12.14 | 2100GG3100LI1 | 0049560 - PIETERMARITZBURG –UMTATA | | |
| | OUTBOUND RO | UTE: | | |
| | | |) HENRIETTA ST, RIGHT INTO JABU NDLOVU ICHMOND RD ONTO R56, N2 SOUTH BOUND | |
| | INBOUND ROUT | | | |
| | RD, RIGHT ONT | ED TAXI RANK AT UMTATA ONTO N2 NORTH O EDENDALE RD, RIGHT INTO CHURCH ST, CHURCH ST RANK NO 3. | BOUND, ONTO R56 ONTO RICHMOND RD, IN RIGHT INTO WEST ST, LEFT INTO LANGALIB | NTO ALEXANDRA RD, LEFT INTO CAMPS DRIFT ALELE ST, LEFT INTO RETIEF ST LEFT INTO |
| 12.15 | 2100GG2100GG | 00049562 - PIETERMARITZBURG – HARRISM | ITH | |
| | RD ONTO N3 NO | | HARRISMITH, | FT INTO CHATTERTON RD, INTO TOWN BUSH |
| 10.10 | (GREYTOWN RE | ED TAXI RANK AT HARRISMITH (NO PICK UP), INTO CHURCH ST, RIGHT INTO OTTO ST, | OF PASSENGERS) ONTO N3 SOUTH BOUNI LEFT INTO PIETERMARITZ ST, INTO PINE ST | D ONTO OFF RAMP AT BHAMBATHA RD TO CHURCH ST RANK NO 1. |
| 12.16 | | 10049563 - PIETERMARITZBURG- JOHANNES | BURG | |
| | RD ONTO N3 NO | ST RANK NO 2 ONTO CHURCH ST, RIGHT IN | NTO WEST ST, RIGHT INTO VICTORIA RD, LE INTO JEPPE ST, RIGHT INTO SAUER ST, RIG | FT INTO CHATTERTON RD, INTO TOWN BUSH GHT INTO BREE ST, LEFT INTO WANDERERS ST |
| | | | N3 INTO BHAMBATHA RD INTO CHURCH ST, NK NO 2 | RIGHT INTO OTTO ST, LEFT INTO |
| 12.17 | 22068T22068T00 | 0049533 - PIETERMARITZBURG TO DURBAN | | |
| | INTO ALAN PAT ALTERNATIVE C INTO CHIEF ALE RANK ON OLD M INBOUND ROUT ST, RIGHT INTO | ON ST ONTO N3, INTO OLD DUTCH RD, TO A DUTBOUND ROUTE: FROM CHURCH ST RAN SERT LUTHULI ST, INTO ALAN PATON ST ON MAIN RD IN PINETOWN, NO PICKING UP, FOI TE: FROM ALICE STREET RANK DURBAN DIR EAST ST, LEFT INTO PIETERMARITZ ST LEF | K NO. 3 INTO OLD MARKET ST, INTO HENRIE TO N3, ONTO M13, INTO OLD MAIN RD PINET LOW OLD MAIN RD ONTO N3, INTO OLD DUT ECTLY ONTO N3 TAKE OFF RAMP AT BHAM FT INTO BOSHOFF ST RIGHT INTO CHURCH 3 | TTA ST, RIGHT INTO JABU NDLOVU ST, LEFT TOWN, DROP OFF PASSENGERS AT APPROVED TCH RD INTO ALICE STREET RANK DURBAN. 3ATHA RD (OLD GREVTOWN RD), INTO CHURCH |

| | | transport Department: Transport Province of KwaZulu-Nata | al | GAZETTE LGKZNG46-2024-FEB REGION: ALL |
|-------|---|---|---|--|
| 12.18 | | | PO (ASSOCIATION LIMIT: MAXIMUM 20 |) VEHICLES PER DAY) |
| | INTO ALAN PATO INBOUND ROUT RIGHT ONTO ED | ST RANK NO. 3 INTO OLD MARKET S ON ST, LEFT INTO ALEXANDRA RD, O E: FROM APPROVED TAXI RANK AT I) | NTO RICHMOND RD ONTO R56, TO AI KOPO ONTO R 56 ONTO RICHMOND R | ABU NDLOVU ST, LEFT INTO CHIEF ALBERT LUTHULI ST, PPROVED TAXI RANK AT IXOPO. D, INTO ALEXANDRA RD, LEFT INTO CAMPS DRIFT RD, ANGALIBALELE ST, LEFT INTO RETIEF ST LEFT INTO |
| 12.19 | 2100GG2100I910 | 049543 - PIETERMARITZBURG - RICH | MOND (ASSOCIATION LIMIT: MAXIMU | M 18 VEHICLES PER DAY) |
| | INTO ALAN PATO INBOUND ROUT RIGHT ONTO ED | ST RANK NO. 3 INTO OLD MARKET S ON ST, LEFT INTO ALEXANDRA RD, O E: FROM APPROVED TAXI RANK AT F | NTO RICHMOND RD ONTO R56, TO AI | ABU NDLOVU ST, LEFT INTO CHIEF ALBERT LUTHULI ST, PPROVED TAXI RANK AT RICHMOND. ND RD, INTO ALEXANDRA RD, LEFT INTO CAMPS DRIFT RD, ANGALIBALELE ST, LEFT INTO RETIEF ST LEFT INTO |
| 12.20 | 2100GG21006S1 | 0049552 - PIETERMARITZBURG - GRE | YTOWN (ASSOCIATION LIMIT: 25 VEH | ICLES PER DAY) |
| | OUTBOUND ROU | JTE: FROM DORPSPRUIT TAXI TERMI | NAL ONTO BHAMBATHA RD ONTO R3 | 3 TO APPROVED TAXI RANK IN GREYTOWN. |
| | | | REYTOWN ONTO R33 ONTO BHAMBA CHURCH ST, INTO BHAMBATHA RD 1 | THA RD INTO CHURCH ST, LEFT INTO WEST ST LEFT INTO O DORPSPRUIT TAXI TERMINAL. |
| 12.21 | 2100GG2207KA1 | 0049555 - PIETERMARITZBURG - KRA | NSKOP (ASSOCIATION LIMIT: MAXIM | JM 10 VEHICLES PER DAY) |
| | OUTBOUND ROU | JTE: FROM DORPSPRUIT TAXI TERMI | NAL ONTO BHAMBATHA RD ONTO R3 | 3 ONTO R74 TO APPROVED TAXI RANK IN KRANSKOP. |
| | | | | D BHAMBATHA RD INTO CHURCH ST, LEFT INTO WEST ST BATHA RD TO DORPSPRUIT TAXI TERMINAL. |

| ~ | | transport | | GAZETTE |
|------|---|---|-----------------------------|--|
| 25 | | Department: | | |
| 2 | | Transport | | LGKZNG46-2024-FEB |
| | AUTOMALINE STUDE | Province of KwaZulu-Natal | | REGION: ALL |
| 1) | Application Nu | nber: APP0170292 | 2) | Gazette Number: LGKZNG46-2024-FEB |
| 3) | Applicant: MR | | 4) | Applicant Address: |
| | ID NO. 4105285 Association: Pl | 152081 ESANG RIVER TRANSPORT SERVICES | | 36 HARCOMBE GARDENS MAYVILLE DURBAN |
| | | | | KWAZULU NATAL |
| | | | | 4001 |
| 5) | | e Holder: NOT APPLICABLE | 6) | Existing Licence Holder Address: |
| | ID NO. NOT API | | | NOT APPLICABLE |
| 7) | Type of applica | tion: NEW OPERATING LICENCE | 8) | Operating Licence Number: LGKZN1403001377 |
| 9) | Vehicle Type: N | IINIBUS TAXI | 10) | 1 X 9-16 (SEATED) + 0 (STANDING) |
| 11) | Region: GREAT | ER NORTH | | |
| 12.1 | 2206LS2206LS0 | 0054209 - UMDLOTI TO DURBAN | | |
| | ON-RAMP M4 S | | HTHOUSE ROA | AD, LEFT TANNAGER WAY, LAGOON DRIVE, LIGHTHOUSE ROAD |
| | GREY STREET, | | | STREET, RIGHT WARWICK AVENUE, RIGHT ALICE STREET, RIGHT REET, RIGHT OLD FORT ROAD, LEFT M4, HENCE ALONG THE SAME |
| 12.2 | | 0054210 - WATERLOO TO DURBAN | | |
| | A) FROM AN AP | PROVED RANK IN CROCODILE ROAD, BAT ROAD, WOO | DDPECKER RC | DAD. STIFANOT ROAD 20214. PYTHON ROAD. WOODPECKER ROAD |
| | | M24 OFF RAMP SOUTH ALONG M4, INTO STANGER STF RIGHT INTO GREY STREET, LEFT INTO PRINCE EDWAF | | NTO ORDINANCE ROAD, INTO LEOPOLD STREET, RIGHT INTO XI RANK. |
| | B) FROM APPR ROAD 20113; LE FIRST ALTERNA | MON ROAD 2028, CROCODILE ROAD, PLUM STREET 20 | ROAD 20250, 0108, ON M27 | LOVISA ROAD, ROAD 20214, STIFANOT ROAD, ROAD 20114, LILLY TO M4 OFF – RAMP SOUTH ALONG M4 TO - |
| | UMHLANGA RO ROAD M4 SOUT | | MING LIGHTH | OUSE ROAD, TANNAGER WAY, LAGOON DRIVE, LIGHTHOUSE |
| | SECOND ALTER | RNATIVE. | | |
| | AVENUE, RIGH | | ONG M4 INTO | JE, AND TURN AROUND AT THE TAXI RANK ON ARMSTRONG STANGER STREET, RIGHT ORDINANCE ROAD, INTO LEOPOLD ET, LEFT INTO PRINCE ALFRED STREET TAXI RANK. |
| | RETURN ROUT | Ε. | | |
| | | EDWARD STREET, LEFT INTO FIELD STREET, RIGHT IN TERNATIVES SET OUT ABOVE IN REVERSE. | TO OLD FORT | ROAD, LEFT INTO STANGER STREET INTO M4 AND PROCEED |
| 12.3 | 2206LS2206LS0 | 0054211 - WATERLOO TO VERULAM | | |
| | ROAD TO M27 A (B). FROM APPE | LONG M27 TO THE TAXI RANK IN IRELAND STREET AN | D RETURN AL , TO ROAD 20 | 250, ROAD 2026, LOVISA ROAD, 2028, CROCODILE ROAD, PLUM |
| | FIRST ALTERNA | ATIVE | | |
| | | THE ROUTES AS SET OUT IN PARAGRAPHS (A) AND (B) RELAND STREET TAXI RANK AND RETURN ALONG THE | | TO LOTUS ROAD, TEMPLE VALLEY, GARLAND STREET, MOSS |
| | SECOND ALTER | RNATIVE | | |
| | _ | RANK PROCEED TO SOUTH RIDGE, WATERLOO MPA W | AYBRIDGE, M2 | 27 TO WATERLOO. |
| 12.4 | 2206LS2206LS0 | 0054212 - WATERLOO TO PHOENIX PLAZA | | |
| | RÓAD TO M27 1 | | | ER ROAD, STIFANAT ROAD 20214, PYTHON ROAD, WOODPECKER Y, PROCEED ALONG PHOENIX HIGHWAY TO PHOENIX PLAZA TAXI |
| | 20113, LEMON PROCEED ALO | ROAD 2028, CROCODILE ROAD, PLUM STREET ON M27 NG PHOENIX P1929 TAXI RANK AND RETURN ALONG TH | TO M4 ON RAI | 6, LOVISA ROAD 20214, STIFANAT ROAD, ROAD 20114, LILLY ROAD MP SOUTH TO R79, OTTAWA R102 TO PHOENIX HIGHWAY, TE. |
| 12.5 | 2206LS2206LS0 | 0054213 - PIESANG TO KWAMASHU STATION | | |
| | | N ROAD 108466 (NEW ROAD) LEFT INTO ITHENDELE DR DAD TO RANK AND RETURN ALONG THE SAME ROUTE. | IVE INTO NYA | LA ROAD, LEFT INTO SIBISI ROAD, RIGHT BHEJANE ROAD, RIGHT |



transport Department: Transport

GAZETTE

LGKZNG46-2024-FEB

REGION: ALL

12.6 2206LS2206LS00054214 - PIESANG TO DURBAN

> FROM RANK ROAD 108466 (NEW ROAD) LEFT DALMENY ROAD, LEFT NTUZUMA ACCESS ROAD BECOMING ROAD 102 UMNGENI ROAD, SOLDIERS WAY TO SOLDIERS WAY TAXI RANK, RIGHT INTO FIELD STREET, LEFT INTO LEOPOLD STREET TO CENTENARY ROAD RANK.

> FROM RANK ROAD 108466 (NEW ROAD), LEFT DALMENY ROAD, LEFT NTUZUMA ACCESS ROAD RIGHT BECOMING R102, M25, RIGHT ALONG N2 TO N2 OFF RAMP WITH INANDA ROAD, LEFT M21 INANDA ROAD THROUGH SPRINGFIELD PARK, RIGHT NORTH COAST ROAD, BECOMING UMNGENI ROAD, RIGHT LEOPOLD STREET WARWICK AVENUE TO CENTENARY ROAD TAXI RANK. (NO PICKING UP OF PASSENGERS ALONG UMNGENI ROAD).

FROM RANK ROAD 108466 (NEW ROAD), LEFT DALMENY ROAD LEFT NTUZUMA ACCESS ROAD BECOMING ROAD 102 M25, RIGHT N2 ALONG N2 TO ITS OFF RAMPWITH M21 AND UMNGENI LEFT M19, INTO UMNGENI M19 CONNAUGHT BRIDGE, UMNGENI ROAD SOLDIERS WAY TAXI RANK, RIGHT INTO FIELD STREET, LEFT INTO LEOPOLD STREET, WARWICK AVENUE TO CENTENARY ROAD TAXI RANK.(NO PICKING UP OF PASSENGERS ALONG UMNGENI ROAD).

| | | transport Department: Transport Province of KwaZulu-Natal | | GAZETTE LGKZNG46-2024-FEB REGION: ALL | |
|------|---|--|-----|---|--|
| 1) | Application Num | iber: APP0170296 | 2) | Gazette Number: LGKZNG46-2024-FEB | |
| 3) | Applicant: PP M ID NO. 54120352 Association: ML | | 4) | Applicant Address: P O BOX 1214 CATO RIDGE | |
| 5) | Existing Licence ID NO. NOT APP | e Holder: NOT APPLICABLE LICABLE | 6) | 3680 Existing Licence Holder Address: NOT APPLICABLE | |
| 7) | Type of applicat | ion: INCREASE IN CARRYING CAPACITY AND COV | 8) | Operating Licence Number: LGKZN1503000357 | |
| 9) | Vehicle Type: M | IDIBUS | 10) | 1 X 22 (SEATED) + 0 (STANDING) | |
| 11) | Region: DURBA | N WEST | | | |
| 12.1 | 1 2206RK2206RK00050297 - NO 9 TAXI RANK TO PINETOWN. FROM TAXI RANK ON D1002, TURN RIGHT D1002 BECOMING D1004, TURN LEFT R103 PASS BOTHAS HILL, HILLCREST, TURN LEFT M13, PASS GILLITS, MAYTIME STORES, FIELDS HILL, TURN LEFT OLD MAIN ROAD, TURN RIGHT ANDERSON ROAD, TURN LEFT STANFIELD LANE TURN HILL STREET TAXI RANK AND RETURN TO NO. 9 ON THE SAME ROUTE. | | | | |
| 12.2 | | | | | |

| | transport Department: Transport Province of KwaZulu-Natal | | GAZETTE LGKZNG46-2024-FEB REGION: ALL |
|------|---|-----|---|
| 1) | Application Number: APP0170301 | 2) | Gazette Number: LGKZNG46-2024-FEB |
| 3) | Applicant: INJABULO BUS AND TRANSPORT SERVICES ID NO. 2023/955336/07 Association: NOT AVAILABLE | 4) | Applicant Address: LOT 82 EMONA TONGAAT |
| 5) | Existing Licence Holder: M SATHANLAL ID NO. 6612055115089 | 6) | 4400 Existing Licence Holder Address: P O BOX 1220 TONGAAT |
| 7) | Type of application: DECEASED TRANSFER | 8) | 4400 Operating Licence Number: LGKZN0401000431 |
| 9) | Vehicle Type: BUS | 10) | 1 X 48 (SEATED) + 48 (STANDING) |
| 11) | Region: ETHEKWENI AND ILEMBE | 10) | |
| 12.1 | KZPRERC2818149 - VARIOUS BUS ROUTES – NDWEDWE COURT TO TON PASSENGERS AND THEIR PERSONAL EFFECTS: FROM NDWEDWE COURT TO TONGAAT BUS RANK VIA FIRE HOUSE MG COURT AND RETURN. SCALE OF CHARGES: NDWEDWE TO TONGAAT BUS RANK 40C UMZINDUZE TO TONGAAT BUS RANK 40C UMZINDUZE TO TONGAAT BUS RANK 30C KASSEMBE STORE TO TONGAAT BUS RANK 20C FIRE HOUSE TO TONGAAT BUS RANK 20C FIRE HOUSE TO TONGAAT BUS RANK 10C INTERMEDIATE PASSENGERS 10C GOODS UP TO 10KG 10C GOODS OVER 10KG 20C | | |

| | | transport | | GAZETTE | |
|--------------|--|--|---|--|--|
| 2 | | Department: | | | |
| | | Transport | | REGION: ALL | |
| | Aller Shine | Province of KwaZulu-Natal | | | |
| ., | Application Nun Applicant: NE M | nber: APP0170306 ALIMELA | 2) 4) | Gazette Number: LGKZNG46-2024-FEB Applicant Address: | |
| - / I | ID NO. 78090805 | | -) | PO BOX 240 WARTBURG | |
| | | | | 3233 | |
| | Existing Licence ID NO. 70040259 | e Holder: SM MALIMELA 020088 | 6) | Existing Licence Holder Address: 10 THE OLIVERS 150 PIETERMARITZBURG STREET PIETERMARIZBURG 3201 | |
| 7) . | Type of applicat | ion: DECEASED TRANSFER | 8) | Operating Licence Number: LGKZN0403001475 | |
| | Vehicle Type: M Region: UMGUN | | 10) | 1 X 15 (SEATED) + 0 (STANDING) | |
| 11) 12.1 | , . | 10010DL0V0 0049536 - PIETERMARITZBURG - EMPANGENI (ASSOCIATION | BESTR | CTION: MAXIMUM 6 VEHICLES PER DAY) | |
| | | | | NRIETTA ST, RIGHT INTO JABU NDLOVU ST, LEFT INTO CHIEF | |
| | | I ST, INTO ALAN PATON ST ONTO N3, ONTO N2 TAKE OFF R | | | |
| | RD (OLD GREYT RIGHT INTO OTT | OWN RD), INTO CHURCH ST, RIGHT INTO EAST ST, LEFT INT | O PIETE | AIN RD (R34) ONTO N2 ONTO N3 TAKE OFF RAMP AT BHAMBATHA RMARITZ ST LEFT INTO BOSHOFF ST RIGHT INTO CHURCH ST, CHURCH ST, RIGHT INTO WEST ST, LEFT INTO LANGALIBALELE ST, | |
| 12.2 | 2100GG2100HE1 | 0049538 - PIETERMARITZBURG - PORT SHEPSTONE (ASSOC | CIATION | LIMIT: MAXIMUM 8 VEHICLES PER DAY) | |
| | INTO ALAN PATO SHEPSTONE, NO INBOUND ROUT N3, TAKE OFF R BOSHOFF ST RII WEST ST, LEFT | ST RANK NO. 3 INTO OLD MARKET ST, INTO HENRIETTA ST, ON ST ONTO N3, ONTO N2 SOUTH BOUIND, TAKE OFF RAMP PICK UP AND RETURN TO PIETERMARITZBURG EMPTY. E: FROM APPROVED TAXI RANK IN PORT SHEPSTONE NO P AMP AT BHAMBATHA RD (OLD GREYTOWN RD), INTO CHURG BHT INTO CHURCH ST, RIGHT INTO OTTO ST, LEFT INTO PIE INTO LANGALIBALELE ST, INTO OLD MARKET TO CHURCH S | AT ORIB ICK UP C CH ST, R TERMAR T RANK | | |
| 12.3 | 2100GG2209WC | 10049539 - PIETERMARITZBURG - ISIPINGO (ASSOCIATION L | IMIT: MA | XIMUM 10 VEHICLE PER DAY) | |
| | OUTBOUND ROUTE: FROM CHURCH ST RANK NO. 3 INTO OLD MARKET ST, INTO HENRIETTA ST, RIGHT INTO JABU NDLOVU ST, LEFT INTO CHIEF ALBERT LUTHULI ST, INTO ALAN PATON ST ONTO N3, ONTO N2 SOUTH BOUND, TAKE OFF AMP AT R102 PROSPECTON RD, TO APPROVED TAXI RANK AT ISIPINGO. INBOUND ROUTE: FROM APPROVED TAXI RANK AT ISIPINGO ONTO PROSPECTON ROAD ONTO N2 NORTH BOUND, ONTO N3, TAKE OFF RAMP AT BHAMBATHA RD (OLD GREYTOWN RD), INTO CHURCH ST, RIGHT INTO FASS ST, LEFT INTO PIETERMARITZ ST INTO LEFT INTO BOSHOFF ST RIGHT INTO CHURCH ST, RIGHT INTO OST, LEFT INTO PIETERMARITZ ST, LEFT INTO CHURCH ST, RIGHT INTO BOSHOFF ST, LEFT INTO LANGALIBALELE ST, INTO OLD MARKET TO CHURCH ST RANK NO 3. | | | | |
| 12.4 | | 0049540 - PIETERMARITZBURG - KOKSTAD (ASSOCIATION L | | | |
| | OUTBOUND ROUTE: FROM CHURCH ST RANK NO. 3 INTO OLD MARKET ST, INTO HENRIETTA ST, RIGHT INTO JABU NDLOVU ST, LEFT INTO CHIEF ALBERT LUTHULI ST, INTO ALAN PATON ST, LEFT INTO ALEXANDRA RD, ONTO RICHMOND RD ONTO R56, N2 SOUTH BOUND, TO APPROVED TAXI RANK IN KOKSTAD. INBOUND ROUTE: FROM APPROVED TAXI RANK IN KOKSTAD ONTO N2 NORTH BOUND, ONTO R 56 ONTO RICHMOND RD, INTO ALEXANDRA RD, LEFT INTO CAMPS DRIFT RD, RIGHT ONTO EDENDALE RD, RIGHT INTO CHURCH ST, RIGHT INTO WEST ST, LEFT INTO LANGALIBALELE ST, LEFT INTO RETIEF ST, LEFT INTO CHURCH ST TO CHURCH ST RANK NO 3. | | | | |
| 12.5 | 2100GG3100LL1 | 0049541 - PIETERMARITZBURG - UMZIMKHULU (ASSOCIATIO | N LIMIT: | MAXIMUM 8 VEHICLES PER DAY) | |
| | OUTBOUND ROUTE: FROM CHURCH ST RANK NO. 3 INTO OLD MARKET ST, INTO HENRIETTA ST, RIGHT INTO JABU NDLOVU ST, LEFT INTO CHIEF ALBERT LUTHULI ST, INTO ALAN PATON ST, LEFT INTO ALEXANDRA RD, ONTO RICHMOND RD ONTO R56, TO APPROVED TAXI RANK AT UMZIMKHULU. INBOUND ROUTE: FROM APPROVED TAXI RANK AT UMZIMKHULU ONTO R 56 ONTO RICHMOND RD, INTO ALEXANDRA RD, LEFT INTO CAMPS DRIFT RD, RIGHT ONTO EDENDALE RD, RIGHT INTO CHURCH ST, RIGHT INTO WEST ST, LEFT INTO LANGALIBALELE ST, LEFT INTO RETIEF ST LEFT INTO CHURCH ST TO CHURCH ST RANK NO 3. | | | | |
| 12.6 | FROM CHURCH RD ONTO N3 NO INBOUND ROUT | RTH BOUND ONTO N11 TO APPROVED TAXI RANK AT NEWC E: FROM APPROVED TAXI RANK AT NEWCASTLE ONTO N11, | GHT INT ASTLE. ONTO N | O VICTORIA RD, LEFT INTO CHATTERTON RD, INTO TOWN BUSH IS SOUTH BOUND INTO OFF RAMP AT BHAMBATHA RD | |
| 12.7 | | I), INTO CHURCH ST, RIGHT INTO OTTO ST, LEFT INTO PIETE 0049545 - PIETERMARITZBURG - LADYSMITH (ASSOCIATION) | | | |
| | OUTBOUND ROU INTO TOWN BUS INBOUND ROUT (GREYTOWN RD | JTE: FROM CHURCH ST RANK NO 1. ONTO CHURCH ST, RIG SH RD ONTO N3 NORTH BOUND ONTO N11 TO APPROVED T. E: FROM APPROVED TAXI RANK AT LADYSMITH ONTO N11 C), INTO CHURCH ST, RIGHT INTO OTTO ST, LEFT INTO PIETE | HT INTO AXI RANI ONTO N3 ERMARIT | WEST ST, RIGHT INTO VICTORIA RD, LEFT INTO CHATTERTON RD, (AT LADYSMITH. SOUTH BOUND, ONTO OFF RAMP AT BHAMBATHA RD Z ST, INTO PINE ST TO CHURCH ST RANK NO 1. | |
| 12.8 | | 0049546 - PIETERMARITZBURG - ESTCOURT (ASSOCIATION | | | |
| | INTO TOWN BUS | SH RD ONTO N3 NORTH BOUND, OFF RAMP AT ESTCOURT S | OUTH, C | | |
| | INBOUND ROUTE: FROM APPROVED TAXI RANK AT ESTCOURT ONTO R 103 ONTO N3 SOUTH BOUND AT ESCOURT SOUTH ON RAMP, ONTO OFF RAMP AT BHAMBATHA RD (GREYTOWN RD), INTO CHURCH ST, RIGHT INTO OTTO ST, LEFT INTO PIETERMARITZ ST, INTO PINE ST TO CHURCH ST RANK NO 1. | | | | |

| | | transport | GAZETTE |
|-------|---|---|---|
| 2 | | Department: | LGKZNG46-2024-FEB |
| 4 | | Transport Province of KwaZulu-Natal | REGION: ALL |
| 12.9 | 2100GG210019 | 10049547 - PIETERMARITZBURG - BERGVILLE | ASSOCIATION LIMIT: MAXIMUM 6 VEHICLES PER DAY) |
| | | SH RD ONTO N3 NORTH BOUND, ONTO R74 T | HURCH ST, RIGHT INTO WEST ST, RIGHT INTO VICTORIA RD, LEFT INTO CHATTERTON RD, D APPROVED TAXI RANK AT BERGVILLE, NO PICK UP AND RETURN TO |
| 10.10 | (GREYTOWN R | D), INTO CHURCH ST, RIGHT INTO OTTO ST, L | LE NO PICK UP ONTO R74 ONTO N3 SOUTH BOUND ONTO OFF RAMP AT BHAMBATHA RD FT INTO PIETERMARITZ ST, INTO PINE ST TO CHURCH ST RANK NO 1. |
| 12.10 | | | 3 VIA BULWER (ASSOCIATION LIMIT: MAXIMUM 12 VEHICLES PER DAY) D CHURCH ST, LEFT ONTO KEAT ST, INTO EDENDALE RD INTO MR 7, LEFT INTO R 617 |
| | DROP OFF AT A | APPROVED TAXI RANK IN BULWER CONTINUE | ON R617 TO APPROVED TAXI RANK IN UNDERBURG. |
| | BULWER TAXI F | | RG ONTO R 617 TO APPROVED TAXI RANK AT BULWER. NO DROP OFF, ONLY PICK UP AT 7 INTO EDENDALE RD, RIGHT INTO CHURCH ST, LEFT INTO EAST ST, LEFT INTO INAL NO 1. |
| 12.11 | 2100GG2100D5 | 10049551 - PIETERMARITZBURG - MATATIELE | (ASSOCIATION LIMIT: MAXIMUM 20 VEHICLES PER DAY) |
| | RD, INTO RICHI INBOUND ROU CAMPS DRIFT | I ST RANK NO. 2 ONTO CHURCH ST, LEFT INT(MOND RD, INTO R 56 INTO N2 BACK ONTO R 5 TE: FROM APPROVED TAXI RANK AT MATATIE RD, RIGHT INTO EDENDALE RD, RIGHT INTO C | D KEAT ST, INTO EDENDALE RD, LEFT INTO CAMPS DRIFT RD, RIGHT INTO ALEXANDRA 5 TO APPROVED TAXI RANK AT MATATIELE. LE ONTO R 56 ONTO N2 ONTOR 56 INTO RICHMOND RD, INTO ALEXANDRA RD, LEFT INTO HURCH ST, RIGHT INTO WEST ST, LEFT INTO LANGILEBALELE LEFT INTO OLD MARKET TERMARIT2 ST, LEFT INTO PINE ST, TO CHURCH ST RANK NO 2. |
| 12.12 | | | ER (ASSOCIATION LIMIT: MAXIMUM 10 VEHICLES PER DAY) |
| | | | ONTO R33 TO APPROVED TAXI RANK AT NEW HANOVER, NO PICK UP OF PASSENGERS |
| | | | OVER NO PICK UP PASSENGERS ONTO R33 ONTO BHAMBATHA RD INTO CHURCH ST, O EAST ST, RIGHT INTO CHURCH ST, INTO BHAMBATHA RD TO DORPSPRUIT TAXI |
| 12.13 | 2100GG2100E7 | 10049559 - PIETERMARITZBURG - MOOI RIVER | (ASSOCIATION LIMIT: MAXIMUM 10 VEHICLES PER DAY) |
| | OUTBOUND RC | DUTE: FROM DORPSRUIT TAXI TERMINAL ONT | D BHAMBATHA RD ONTO N3 NORTHBOUND TO APPROVED TAXI RANK AT MOOI RIVER. |
| | LEFT INTO PIET | | ER ONTO N3 SOUTHBOUND TO BHAMBATHA RD INTO CHURCH ST, RIGHT INTO OTTO ST, CHURCH ST, RIGHT INTO WEST ST, LEFT INTO LANGALIBALELE ST LEFT INTO EAST ST, |
| 12.14 | 2100GG3100LI1 | 0049560 - PIETERMARITZBURG –UMTATA | |
| | OUTBOUND RC | DUTE: | |
| | INTO ALAN PAT | ON ST, LEFT INTO ALEXANDRA RD, ONTO RIC | IENRIETTA ST, RIGHT INTO JABU NDLOVU ST, LEFT INTO CHIEF ALBERT LUTHULI ST, HMOND RD ONTO R56, N2 SOUTH BOUND, TO APPROVED TAXI RANK AT UMTATA. |
| | INBOUND ROUT | | |
| | RD, RIGHT ONT CHURCH ST TC | O EDENDALE RD, RIGHT INTO CHURCH ST, R O CHURCH ST RANK NO 3. | OUND, ONTO R56 ONTO RICHMOND RD, INTO ALEXANDRA RD, LEFT INTO CAMPS DRIFT GHT INTO WEST ST, LEFT INTO LANGALIBALELE ST, LEFT INTO RETIEF ST LEFT INTO |
| 12.15 | | 600049562 - PIETERMARITZBURG – HARRISMIT | H |
| | RD ONTO N3 N | | |
| | | ED TAXI RANK AT HARRISMITH (NO PICK UP C | PF PASSENGERS) ONTO N3 SOUTH BOUND ONTO OFF RAMP AT BHAMBATHA RD EFT INTO PIETERMARITZ ST, INTO PINE ST TO CHURCH ST RANK NO 1. |
| 12.16 | 2100GG11008Z | 10049563 - PIETERMARITZBURG- JOHANNESB | JRG |
| | RD ONTO N3 N | I ST RANK NO 2 ONTO CHURCH ST, RIGHT INT | O WEST ST, RIGHT INTO VICTORIA RD, LEFT INTO CHATTERTON RD, INTO TOWN BUSH ITO JEPPE ST, RIGHT INTO SAUER ST, RIGHT INTO BREE ST, LEFT INTO WANDERERS ST |
| | | | S INTO BHAMBATHA RD INTO CHURCH ST, RIGHT INTO OTTO ST, LEFT INTO (NO 2 |
| 12.17 | 22068T22068T0 | 0049533 - PIETERMARITZBURG TO DURBAN | |
| | INTO ALAN PAT ALTERNATIVE (INTO CHIEF ALI RANK ON OLD I INBOUND ROUT ST, RIGHT INTO | ON ST ONTO N3, INTO OLD DUTCH RD, TO AL OUTBOUND ROUTE: FROM CHURCH ST RANK BERT LUTHULI ST, INTO ALAN PATON ST ONT MAIN RD IN PINETOWN, NO PICKING UP, FOLL TE: FROM ALICE STREET RANK DURBAN DIRE D EAST ST, LEFT INTO PIETERMARITZ ST LEFT ST, LEFT INTO PINE ST, LEFT INTO CHURCH 3 | HENRIETTA ST, RIGHT INTO JABU NDLOVU ST, LEFT INTO CHIEF ALBERT LUTHULI ST, CE ST RANK DBN. NO. 3 INTO OLD MARKET ST, INTO HENRIETTA ST, RIGHT INTO JABU NDLOVU ST, LEFT D N3, ONTO M13, INTO OLD MAIN RD PINETOWN, DROP OFF PASSENGERS AT APPROVED DW OLD MAIN RD ONTO N3, INTO OLD DUTCH RD INTO ALICE STREET RANK DURBAN. CTLY ONTO N3 TAKE OFF FAMP AT BHAMBATHA RD (OLD GREYTOWN RD), INTO CHURCH INTO BOSHOFF ST RIGHT INTO CHURCH ST, RIGHT INTO OTTO ST, LEFT INTO ST, RIGHT INTO WEST ST, LEFT INTO LANGALIBALELE ST, INTO OLD MARKET TO CHURCH |

| No. | | transport Department: Transport Province of KwaZulu-Natal | GAZETTE LGKZNG46-2024-FEB REGION: ALL |
|-------|---|---|--|
| 12.18 | OUTBOUND ROU | UTE. | ASSOCIATION LIMIT: MAXIMUM 20 VEHICLES PER DAY) |
| | INTO ALAN PATO INBOUND ROUT RIGHT ONTO ED | ON ST, LEFT INTO ALEXANDRA RD, ONTO E: FROM APPROVED TAXI RANK AT IXOP | TO HENRIETTA ST, RIGHT INTO JABU NDLOVU ST, LEFT INTO CHIEF ALBERT LUTHULI ST, RICHMOND RD ONTO R56, TO APPROVED TAXI RANK AT IXOPO. O ONTO R 56 ONTO RICHMOND RD, INTO ALEXANDRA RD, LEFT INTO CAMPS DRIFT RD, GHT INTO WEST ST, LEFT INTO LANGALIBALELE ST, LEFT INTO RETIEF ST LEFT INTO |
| 12.19 | 2100GG2100I910 | 0049543 - PIETERMARITZBURG - RICHMO | ND (ASSOCIATION LIMIT: MAXIMUM 18 VEHICLES PER DAY) |
| | INTO ALAN PATO INBOUND ROUT RIGHT ONTO ED | ST RANK NO. 3 INTO OLD MARKET ST, IN ON ST, LEFT INTO ALEXANDRA RD, ONTO E: FROM APPROVED TAXI RANK AT RICH | TO HENRIETTA ST, RIGHT INTO JABU NDLOVU ST, LEFT INTO CHIEF ALBERT LUTHULI ST, RICHMOND RD ONTO R56, TO APPROVED TAXI RANK AT RICHMOND. MOND ONTO R 56 ONTO RICHMOND RD, INTO ALEXANDRA RD, LEFT INTO CAMPS DRIFT RD, GHT INTO WEST ST, LEFT INTO LANGALIBALELE ST, LEFT INTO RETIEF ST LEFT INTO |
| 12.20 | 2100GG21006S1 | 0049552 - PIETERMARITZBURG - GREYTO | WN (ASSOCIATION LIMIT: 25 VEHICLES PER DAY) |
| | OUTBOUND ROU | UTE: FROM DORPSPRUIT TAXI TERMINAL | ONTO BHAMBATHA RD ONTO R33 TO APPROVED TAXI RANK IN GREYTOWN. |
| | | | TOWN ONTO R33 ONTO BHAMBATHA RD INTO CHURCH ST, LEFT INTO WEST ST LEFT INTO JRCH ST, INTO BHAMBATHA RD TO DORPSPRUIT TAXI TERMINAL. |
| 12.21 | 2100GG2207KA1 | 0049555 - PIETERMARITZBURG - KRANSP | OP (ASSOCIATION LIMIT: MAXIMUM 10 VEHICLES PER DAY) |
| | OUTBOUND ROU | UTE: FROM DORPSPRUIT TAXI TERMINAL | ONTO BHAMBATHA RD ONTO R33 ONTO R74 TO APPROVED TAXI RANK IN KRANSKOP. |
| | | | SKOP ONTO R74 ONTO R33 ONTO BHAMBATHA RD INTO CHURCH ST, LEFT INTO WEST ST IT INTO CHURCH ST, INTO BHAMBATHA RD TO DORPSPRUIT TAXI TERMINAL. |

| 2 | transport Department: Transport Province of KwaZulu-Natal | | GAZETTE LGKZNG46-2024-FEB REGION: ALL | |
|----------------|---|---|--|--|
|) | Application Number: APP0170311 | 2) | Gazette Number: LGKZNG46-2024-FEB | |
| 3) | Applicant: NE MALIMELA ID NO. 7809080563080 Association: PMBURG LONG DISTANCE TAXI ASSOCIATION | 4) | Applicant Address: P O BOX 240 WARTBURG | |
| 5) | Existing Licence Holder: SM MALIMELA ID NO. 7004025920088 | 6) | 3233 Existing Licence Holder Address: 10 THE OLIVERS 150 PIETERMARITZBURG STREET PIETERMARIZBURG 3201 | |
| 7) | Type of application: DECEASED TRANSFER | 8) | Operating Licence Number: LGKZN0403002301 | |
| ,)) 1) | Vehicle Type: MINIBUS Region: UMGUNGUNDLOVU | 10) | 1 X 15 (SEATED) + 0 (STANDING) | |
| 2.1 | 2100GG2207XJ10049536 - PIETERMARITZBURG - EMPANGENI (ASSOCIAT | TION RESTR | RICTION: MAXIMUM 6 VEHICLES PER DAY) | |
| | OUTBOUND ROUTE: FROM CHURCH ST RANK NO. 3 INTO OLD MARKET : ALBERT LUTHULI ST, INTO ALAN PATON ST ONTO N3, ONTO N2 TAKE OF EMPANGENI. | | | |
| | INBOUND ROUTE: FROM APPROVED TAXI RANK AT EMPANGENI DIRECT RD (OLD GREVTOWN RD), INTO CHURCH ST, RIGHT INTO EAST ST, LEFT RIGHT INTO OTTO ST, LEFT INTO PIETERMARITZ ST, LEFT INTO PINE ST INTO OLD MARKET TO CHURCH ST RANK NO 3. | INTO PIET | ERMARITZ ST LEFT INTO BOSHOFF ST RIGHT INTO CHURCH ST, | |
| 2.2 | 2100GG2100HE10049538 - PIETERMARITZBURG - PORT SHEPSTONE (AS | SOCIATION | LIMIT: MAXIMUM 8 VEHICLES PER DAY) | |
| | OUTBOUND ROUTE: FROM CHURCH ST RANK NO. 3 INTO OLD MARKET ST, INTO HENRIETTA ST, RIGHT INTO JABU NDLOVU ST, LEFT INTO CHIEF ALBERT LUTHULI ST, INTO ALAN PATON ST ONTO N3, ONTO N2 SOUTH BOUND, TAKE OFF RAMP AT ORIBI TOLL PLAZA ONTO MAIN RD TO APPROVED TAXI RANK IN PORT SHEPSTONE, NO PICK UP AND RETURN TO PIETERMARITZBURG EMPTY. INBOUND ROUTE: FROM APPROVED TAXI RANK IN PORT SHEPSTONE NO PICK UP ONTO MAIN RD TO N2 NORTH BOUND AT ORIBI TOLL PLAZA, ONTO N3, TAKE OFF RAMP AT BHAMBATHA RD (OLD GREYTOWN RD), INTO CHURCH ST, RIGHT INTO EAST ST, LEFT INTO PIETERMARITZ ST LEFT INTO BOSHOFF ST RIGHT INTO CHURCH ST, RIGHT INTO ST, LEFT INTO PIETERMARITZ ST, LEFT INTO PINE ST, LEFT INTO CHURCH ST, RIGHT INTO WEST ST, LEFT INTO CHURCH ST, RIGHT INTO OUT MARKET TO CHURCH ST RANK NO 3. | | | |
| 2.3 | 2100GG2209WC10049539 - PIETERMARITZBURG - ISIPINGO (ASSOCIATIO | ON LIMIT: M | AXIMUM 10 VEHICLE PER DAY) | |
| | OUTBOUND ROUTE: FROM CHURCH ST RANK NO. 3 INTO OLD MARKET ST, INTO HENRIETTA ST, RIGHT INTO JABU NDLOVU ST, LEFT INTO CHIEF ALBERT LUTHULI ST, INTO ALAN PATON ST ONTO N3, ONTO N2 OUTH BOUND, TAKE OFF AMP AT R102 PROSPECTON RD, TO APPROVED TAXI RANK AT ISIPINGO. INBOUND ROUTE: FROM APPROVED TAXI RANK AT ISIPINGO ONTO PROSPECTON ROAD ONTO N2 NORTH BOUND, ONTO N3, TAKE OFF RAMP AT BHAMBATHA RD (OLD GREYTOWN RD), INTO CHURCH ST, RIGHT INTO EAST ST, LEFT INTO PIETERMARITZ ST INTO LEFT INTO BOSHOFF ST RIGHT INTO CHURCH ST, RIGHT INTO OTO ST, LEFT INTO PIETERMARITZ ST, LEFT INTO PINE ST, LEFT INTO CHURCH ST, RIGHT INTO WEST ST, LEFT INTO LANGALIBALELE ST, INTO OLD MARKET TO CHURCH ST RANK N0 3. | | | |
| 2.4 | 2100GG21009Z10049540 - PIETERMARITZBURG - KOKSTAD (ASSOCIATIO | N LIMIT: MA | AXIMUM 15 VEHICLES PER DAY) | |
| | OUTBOUND ROUTE: FROM CHURCH ST RANK NO. 3 INTO OLD MARKET ALBERT LUTHULI ST, INTO ALAN PATON ST, LEFT INTO ALEXANDRA RD, RANK IN KOKSTAD. INBOUND ROUTE: FROM APPROVED TAXI RANK IN KOKSTAD ONTO N2 M INTO CAMPS DRIFT RD, RIGHT ONTO EDENDALE RD, RIGHT INTO CHUR RETIEF ST, LEFT INTO CHURCH ST TO CHURCH ST RANK NO 3. | ONTO RICH | HMOND RD ONTO R56, N2 SOUTH BOUND, TO APPROVED TAXI IND, ONTO R 56 ONTO RICHMOND RD, INTO ALEXANDRA RD, LEFT | |
| 2.5 | 2100GG3100LL10049541 - PIETERMARITZBURG - UMZIMKHULU (ASSOCIA | ATION LIMIT | : MAXIMUM 8 VEHICLES PER DAY) | |
| | OUTBOUND ROUTE: FROM CHURCH ST RANK NO. 3 INTO OLD MARKET ST, INTO HENRIETTA ST, RIGHT INTO JABU NDLOVU ST, LEFT INTO CHIEF ALBERT LUTHULI ST, INTO ALAN PATON ST, LEFT INTO ALEXANDRA RD, ONTO RICHMOND RD ONTO R56, TO APPROVED TAXI RANK AT UMZIMKHULU. INBOUND ROUTE: FROM APPROVED TAXI RANK AT UMZIMKHULU ONTO R 56 ONTO RICHMOND RD, INTO ALEXANDRA RD, LEFT INTO CAMPS DRIFT RD, RIGHT ONTO EDENDALE RD, RIGHT INTO CHURCH ST, RIGHT INTO WEST ST, LEFT INTO LANGALIBALELE ST, LEFT INTO RETIEF ST LEFT INTO CHURCH ST TO CHURCH ST RANK NO 3. | | | |
| 2.6 | 2100GG2100F510049544 - PIETERMARITZBURG - NEWCASTLE (ASSOCIA FROM CHURCH ST RANK NO 1. ONTO CHURCH ST, RIGHT INTO WEST S RD ONTO N3 NORTH BOUND ONTO N11 TO APPROVED TAXI RANK AT NI INBOUND ROUTE: FROM APPROVED TAXI RANK AT NEWCASTLE ONTO I (GREYTOWN RD), INTO CHURCH ST, RIGHT INTO OTTO ST, LEFT INTO P | T, RIGHT IN EWCASTLE. N11, ONTO I | TO VICTORIA RD, LEFT INTO CHATTERTON RD, INTO TOWN BUSH N3 SOUTH BOUND INTO OFF RAMP AT BHAMBATHA RD | |
| 2.7 | 2100GG2100BF10049545 - PIETERMARITZBURG - LADYSMITH (ASSOCIAT | | | |
| | OUTBOUND ROUTE: FROM CHURCH ST RANK NO 1. ONTO CHURCH ST, INTO TOWN BUSH RD ONTO N3 NORTH BOUND ONTO N11 TO APPROVE INBOUND ROUTE: FROM APPROVED TAXI RANK AT LADYSMITH ONTO N (GREYTOWN RD), INTO CHURCH ST, RIGHT INTO OTTO ST, LEFT INTO P | D TAXI RAN | IK AT LADYSMITH. 3 SOUTH BOUND, ONTO OFF RAMP AT BHAMBATHA RD | |
| 2.8 | 2100GG2100BF10049546 - PIETERMARITZBURG - ESTCOURT (ASSOCIAT | ION LIMIT: 1 | 1 VEHICLES PER DAY) | |
| | OUTBOUND ROUTE: FROM CHURCH ST RANK NO 1. ONTO CHURCH ST, INTO TOWN BUSH RD ONTO N3 NORTH BOUND, OFF RAMP AT ESTCOUR | | | |
| | INBOUND ROUTE: FROM APPROVED TAXI RANK AT ESTCOURT ONTO R AT BHAMBATHA RD (GREYTOWN RD), INTO CHURCH ST, RIGHT INTO OT | | | |

| | | transport Department: Transport | | GAZETTE LGKZNG46-2024-FEB | | |
|-------|---|---|--|--|--|--|
| | Street and State | Province of KwaZulu-Natal | | REGION: ALL | | |
| 12.9 | 2100GG2100191 | 0049547 - PIETERMARITZBURG - BERGV | ILLE (ASSOCIATION LIMIT: MAXIMUM 6 VEHICLE | S PER DAY) | | |
| | OUTBOUND ROUTE: FROM CHURCH ST RANK NO 1. ONTO CHURCH ST, RIGHT INTO WEST ST, RIGHT INTO VICTORIA RD, LEFT INTO CHATTERTON RD, INTO TOWN BUSH RD ONTO N3 NORTH BOUND, ONTO R74 TO APPROVED TAXI RANK AT BERGVILLE, NO PICK UP AND RETURN TO PIETERMARITZBURG EMPTY. | | | | | |
| | | | GVILLE NO PICK UP ONTO R74 ONTO N3 SOUTH ST, LEFT INTO PIETERMARITZ ST, INTO PINE ST | | | |
| 12.10 | 2100GG2100LP1 | 0049550 - PIETERMARITZBURG - UNDER | BERG VIA BULWER (ASSOCIATION LIMIT: MAXI | MUM 12 VEHICLES PER DAY) | | |
| | OUTBOUND RO DROP OFF AT A | UTE: FROM CHURCH ST TERMINAL NO 1 PPROVED TAXI RANK IN BULWER CONT | ONTO CHURCH ST, LEFT ONTO KEAT ST, INTO INUE ON R617 TO APPROVED TAXI RANK IN UN | EDENDALE RD INTO MR 7, LEFT INTO R 617 DERBURG. | | |
| | BULWER TAXI F | | O MR7 INTO EDENDALE RD, RIGHT INTO CHURC | K AT BULWER. NO DROP OFF, ONLY PICK UP AT CH ST, LEFT INTO EAST ST, LEFT INTO | | |
| 12.11 | 2100GG2100D51 | 0049551 - PIETERMARITZBURG - MATAT | IELE (ASSOCIATION LIMIT: MAXIMUM 20 VEHICL | ES PER DAY) | | |
| | RD, INTO RICHN INBOUND ROUT CAMPS DRIFT F | ST RANK NO. 2 ONTO CHURCH ST, LEFT /OND RD, INTO R 56 INTO N2 BACK ONTO 'E: FROM APPROVED TAXI RANK AT MAT ND, RIGHT INTO EDENDALE RD, RIGHT IN | INTO KEAT ST, INTO EDENDALE RD, LEFT INTO) R 56 TO APPROVED TAXI RANK AT MATATIELI ATIELE ONTO R 56 ONTO N2 ONTOR 56 INTO R TO CHURCH ST, RIGHT INTO WEST ST, LEFT IN O PIETERMARITZ ST, LEFT INTO PINE ST, TO CI | E. ICHMOND RD, INTO ALEXANDRA RD, LEFT INTO TO LANGILEBALELE LEFT INTO OLD MARKET | | |
| 12.12 | 2100GG22068T0 | 0049557 - PIETERMARITZBURG - NEW H | ANOVER (ASSOCIATION LIMIT: MAXIMUM 10 VEI | HICLES PER DAY) | | |
| | | | RD ONTO R33 TO APPROVED TAXI RANK AT N | EW HANOVER, NO PICK UP OF PASSENGERS | | |
| | | | HANOVER NO PICK UP PASSENGERS ONTO R T INTO EAST ST, RIGHT INTO CHURCH ST, INTO | | | |
| 12.13 | 2100GG2100E71 | 0049559 - PIETERMARITZBURG - MOOI F | IVER (ASSOCIATION LIMIT: MAXIMUM 10 VEHIC | LES PER DAY) | | |
| | OUTBOUND RO | UTE: FROM DORPSRUIT TAXI TERMINAL | ONTO BHAMBATHA RD ONTO N3 NORTHBOUN | D TO APPROVED TAXI RANK AT MOOI RIVER. | | |
| | LEFT INTO PIET | E: FROM APPROVED TAXI RANK AT MOC ERMARITZ ST, LEFT INTO PINE ST, LEFT URCH ST TO DORPSPRUIT TAXI TERMIN. | INTO CHURCH ST, RIGHT INTO WEST ST, LEFT | HA RD INTO CHURCH ST, RIGHT INTO OTTO ST, INTO LANGALIBALELE ST LEFT INTO EAST ST, | | |
| 12.14 | 2100GG3100LI10 | 0049560 - PIETERMARITZBURG –UMTATA | | | | |
| | OUTBOUND RO | UTE: | | | | |
| | | | NTO HENRIETTA ST, RIGHT INTO JABU NDLOVU O RICHMOND RD ONTO R56, N2 SOUTH BOUND | | | |
| | INBOUND ROUT | E: | | | | |
| | RD, RIGHT ONT | ED TAXI RANK AT UMTATA ONTO N2 NOF O EDENDALE RD, RIGHT INTO CHURCH (CHURCH ST RANK NO 3. | RTH BOUND, ONTO R56 ONTO RICHMOND RD, IF ST, RIGHT INTO WEST ST, LEFT INTO LANGALIB | NTO ALEXANDRA RD, LEFT INTO CAMPS DRIFT ALELE ST, LEFT INTO RETIEF ST LEFT INTO | | |
| 12.15 | 2100GG2100GG | 00049562 - PIETERMARITZBURG – HARR | ISMITH | | | |
| | RD ONTO N3 NC | | | FT INTO CHATTERTON RD, INTO TOWN BUSH | | |
| 12.16 | (GREYTOWN RE | ED TAXI RANK AT HARRISMITH (NO PICK | UP OF PASSENGERS) ONTO N3 SOUTH BOUN ST, LEFT INTO PIETERMARITZ ST, INTO PINE ST | | | |
| 12.10 | OUTBOUND RO | | iesbund | | | |
| | FROM CHURCH RD ONTO N3 NC | ST RANK NO 2 ONTO CHURCH ST, RIGH | | FT INTO CHATTERTON RD, INTO TOWN BUSH BHT INTO BREE ST, LEFT INTO WANDERERS ST | | |
| | | | TO N3 INTO BHAMBATHA RD INTO CHURCH ST, RANK NO 2 | RIGHT INTO OTTO ST, LEFT INTO | | |
| 12.17 | 22068T22068T00 | 0049533 - PIETERMARITZBURG TO DURB | AN | | | |
| | INTO ALAN PAT ALTERNATIVE C INTO CHIEF ALE RANK ON OLD M INBOUND ROUT ST, RIGHT INTO | ON ST ONTO N3, INTO OLD DUTCH RD, T DUTBOUND ROUTE: FROM CHURCH ST R BERT LUTHULI ST, INTO ALAN PATON ST JAIN RD IN PINETOWN, NO PICKING UP, E: FROM ALICE STREET RANK DURBAN EAST ST, LEFT INTO PIETERMARITZ ST | ANK NO. 3 INTO OLD MARKET ST, INTO HENRIE ONTO N3, ONTO M13, INTO OLD MAIN RD PINET FOLLOW OLD MAIN RD ONTO N3, INTO OLD DU DIRECTLY ONTO N3 TAKE OFF RAMP AT BHAMI LEFT INTO BOSHOFF ST RIGHT INTO CHURCH 3 | TTA ST, RIGHT INTO JABU NDLOVU ST, LEFT IOWN, DROP OFF PASSENGERS AT APPROVED ICH RD INTO ALICE STREET RANK DURBAN. BATHA RD (OLD GREYTOWN RD), INTO CHURCH | | |

| | | transport Department: Transport Province of KwaZulu-Nata | al | | GAZETTE LGKZNG46-2024-FEB REGION: ALL | |
|-------|---|--|---|--|---|------|
| 12.18 | 2100GG21008Q1 OUTBOUND BOU | 0049542 - PIETERMARITZBURG - IXO | PO (ASSOCIATION LIMIT: MAXI | MUM 20 VEHICLES PE | R DAY) | |
| | FROM CHURCH INTO ALAN PATO INBOUND ROUTI RIGHT ONTO ED | ST RANK NO. 3 INTO OLD MARKET S ON ST, LEFT INTO ALEXANDRA RD, O E: FROM APPROVED TAXI RANK AT I | NTO RICHMOND RD ONTO R50 (OPO ONTO R 56 ONTO RICH) | 6, TO APPROVED TAXI MOND RD, INTO ALEXA | ST, LEFT INTO CHIEF ALBERT LUTHULI S RANK AT IXOPO. INDRA RD, LEFT INTO CAMPS DRIFT RD E ST, LEFT INTO RETIEF ST LEFT INTO | |
| 12.19 | 2100GG2100l910 | 049543 - PIETERMARITZBURG - RICH | MOND (ASSOCIATION LIMIT: N | 1AXIMUM 18 VEHICLES | S PER DAY) | |
| | INTO ALAN PATO INBOUND ROUTI RIGHT ONTO ED | ST RANK NO. 3 INTO OLD MARKET S ON ST, LEFT INTO ALEXANDRA RD, O E: FROM APPROVED TAXI RANK AT F | NTO RICHMOND RD ONTO R50 ICHMOND ONTO R 56 ONTO F | 5, TO APPROVED TAXI IICHMOND RD, INTO A | ST, LEFT INTO CHIEF ALBERT LUTHULI S RANK AT RICHMOND. LEXANDRA RD, LEFT INTO CAMPS DRIF E ST, LEFT INTO RETIEF ST LEFT INTO | |
| 12.20 | 2100GG21006S1 | 0049552 - PIETERMARITZBURG - GRE | YTOWN (ASSOCIATION LIMIT: | 25 VEHICLES PER DA | Y) | |
| | OUTBOUND ROU | JTE: FROM DORPSPRUIT TAXI TERM | NAL ONTO BHAMBATHA RD O | NTO R33 TO APPROVE | ED TAXI RANK IN GREYTOWN. | |
| | | E: FROM APPROVED TAXI RANK IN G ST LEFT INTO EAST ST, RIGHT INTO | | | CHURCH ST, LEFT INTO WEST ST LEFT I IT TAXI TERMINAL. | INTO |
| 12.21 | 2100GG2207KA1 | 0049555 - PIETERMARITZBURG - KRA | NSKOP (ASSOCIATION LIMIT: | MAXIMUM 10 VEHICLE | S PER DAY) | |
| | OUTBOUND ROU | JTE: FROM DORPSPRUIT TAXI TERM | NAL ONTO BHAMBATHA RD O | NTO R33 ONTO R74 TO | O APPROVED TAXI RANK IN KRANSKOP | |
| | | E: FROM APPROVED TAXI RANK IN K BALIBALELE ST LEFT INTO EAST ST, F | | | RD INTO CHURCH ST, LEFT INTO WEST DORPSPRUIT TAXI TERMINAL. | ST |

| | | transport | | GAZETTE | | |
|-----------|--|---|---------------------------|---|--|--|
| 2 | | Department: | | | | |
| | | Transport | | REGION: ALL | | |
| | State . | Province of KwaZulu-Natal | | REGION: ALL | | |
| 1) | Application Nur | nber: APP0170317 | 2) | Gazette Number: LGKZNG46-2024-FEB | | |
| 3) | Applicant: NE N ID NO. 78090805 | | 4) | Applicant Address: P O BOX 240 | | |
| | Association: PM | IBURG LONG DISTANCE TAXI ASSOCIATION | | WARTBURG 3233 | | |
| 5) | Existing Licence ID NO. 70040259 | e Holder: SM MALIMELA | 6) | Existing Licence Holder Address: 10 THE OLIVERS | | |
| | ID NO. 7004025 | 320088 | | 150 PIETERMARITZBURG STREET | | |
| | | | | PIETERMARIZBURG 3201 | | |
| 7) | | ion: DECEASED TRANSFER | 8) | Operating Licence Number: LGKZN0403000720 | | |
| 9) 11) | Vehicle Type: M Region: UMGUN | | 10) | 1 X 15 (SEATED) + 0 (STANDING) | | |
| 12.1 | - | 0049536 - PIETERMARITZBURG - EMPANGENI (ASSOCIAT | ION RESTR | ICTION: MAXIMUM 6 VEHICLES PER DAY) | | |
| | | | | NRIETTA ST, RIGHT INTO JABU NDLOVU ST, LEFT INTO CHIEF | | |
| | ALBERT LUTHUI EMPANGENI. | LI ST, INTO ALAN PATON ST ONTO N3, ONTO N2 TAKE OF | F RAMP AT | MAIN RD (R34) EMPANGENI TO APPROVED TAXI RANK AT | | |
| | | | | AIN RD (R34) ONTO N2 ONTO N3 TAKE OFF RAMP AT BHAMBATHA ERMARITZ ST LEFT INTO BOSHOFF ST RIGHT INTO CHURCH ST, | | |
| | RIGHT INTO OT | ET TO CHURCH ST RANK NO 3. | LEFT INTO | CHURCH ST, RIGHT INTO BOSINGFF ST HIGHT INTO CHORGETST, CHURCH ST, RIGHT INTO WEST ST, LEFT INTO LANGALIBALELE ST, | | |
| 12.2 | | 0049537 - PIETERMARITZBURG - HAMMERSDALE (ASSOC | CIATION LIM | IT: MAXIMUM 15 VEHICLES PER DAY) | | |
| | OUTBOUND RO | | ST RIGHT I | NTO JABU NDLOVU ST, LEFT INTO CHIEF ALBERT LUTHULI ST, | | |
| | INTO ALAN PAT | ON ST ONTO N3, TAKE OFF RAMP AT CATO RIDGE RIGHT | ONTO P38 | | | |
| | GREYTOWN RD |), INTO CHURCH ST, RIGHT INTO EAST ST, LEFT INTO PIE | TERMARITZ | Z ST LEFT INTO BOSHOFF ST RIGHT INTO CHURCH ST, RIGHT INTO , RIGHT INTO WEST ST, LEFT INTO LANGALIBALELE ST, INTO OLD | | |
| 12.3 | MARKET TO CH | JRCH ST RANK NO 3. 0049538 - PIETERMARITZBURG - PORT SHEPSTONE (AS | | | | |
| 12.5 | OUTBOUND RO | · · | SOCIATION | | | |
| | FROM CHURCH | ST RANK NO. 3 INTO OLD MARKET ST, INTO HENRIETTA | ST, RIGHT I MP AT ORIB | NTO JABU NDLOVU ST, LEFT INTO CHIEF ALBERT LUTHULI ST, I TOLL PLAZA ONTO MAIN RD TO APPROVED TAXI RANK IN PORT | | |
| | SHEPSTONE, NO INBOUND ROUT | D PICK UP AND RETURN TO PIETERMARITZBURG EMPTY E: FROM APPROVED TAXI RANK IN PORT SHEPSTONE N | ′. O PICK UP (| DNTO MAIN RD TO N2 NORTH BOUND AT ORIBI TOLL PLAZA, ONTO | | |
| | BOSHOFF ST RI | | PIETERMA | NGHT INTO EAST ST, LEFT INTO PIETERMARITZ ST LEFT INTO RITZ ST, LEFT INTO PINE ST, LEFT INTO CHURCH ST, RIGHT INTO NO 3. | | |
| 12.4 | 2100GG2209WC10049539 - PIETERMARITZBURG - ISIPINGO (ASSOCIATION LIMIT: MAXIMUM 10 VEHICLE PER DAY) | | | | | |
| | OUTBOUND RO | | ST, RIGHT I | NTO JABU NDLOVU ST, LEFT INTO CHIEF ALBERT LUTHULI ST, | | |
| | INBOUND ROUT | E: FROM APPROVED TAXI RANK AT ISIPINGO ONTO PRO | SPECTON F | PROSPECTON RD, TO APPROVED TAXI RANK AT ISIPINGO. ROAD ONTO N2 NORTH BOUND, ONTO N3, TAKE OFF RAMP AT | | |
| | INTO CHURCH S | ST, RIGHT INTO OTTO ST, LEFT INTO PIETERMARITZ ST, L | | FT INTO PIETERMARITZ ST INTO LEFT INTO BOSHOFF ST RIGHT INE ST, LEFT INTO CHURCH ST, RIGHT INTO WEST ST, LEFT INTO | | |
| 12.5 | _ | EST, INTO OLD MARKET TO CHURCH ST RANK NO 3. 0049540 - PIETERMARITZBURG - KOKSTAD (ASSOCIATIO | N LIMIT: MA | XIMUM 15 VEHICLES PER DAY) | | |
| | | | | NRIETTA ST, RIGHT INTO JABU NDLOVU ST, LEFT INTO CHIEF | | |
| | RANK IN KOKST | AD. | | IMOND RD ONTO R56, N2 SOUTH BOUND, TO APPROVED TAXI | | |
| | INTO CAMPS DF | | | ND, ONTO R 56 ONTO RICHMOND RD, INTO ALEXANDRA RD, LEFT IT INTO WEST ST, LEFT INTO LANGALIBALELE ST, LEFT INTO | | |
| 12.6 | | 0049541 - PIETERMARITZBURG - UMZIMKHULU (ASSOCIA | TION LIMIT: | MAXIMUM 8 VEHICLES PER DAY) | | |
| | OUTBOUND RO | | | | | |
| | INTO ALAN PAT | ON ST, LEFT INTO ALEXANDRA RD, ONTO RICHMOND RD | ONTO R56, | NTO JABU NDLOVU ST, LEFT INTO CHIEF ALBERT LUTHULI ST, TO APPROVED TAXI RANK AT UMZIMKHULU. RICHMOND RD, INTO ALEXANDRA RD, LEFT INTO CAMPS DRIFT | | |
| | RD, RIGHT ONT | | | FT INTO LANGALIBALELE ST, LEFT INTO RETIEF ST LEFT INTO | | |
| 12.7 | 2100GG2100F51 | 0049544 - PIETERMARITZBURG - NEWCASTLE (ASSOCIAT | | | | |
| | RD ONTO N3 NC | ST HANK NO 1. ONTO CHURCH ST, RIGHT INTO WEST ST IRTH BOUND ONTO N11 TO APPROVED TAXI RANK AT NE E: FROM APPROVED TAXI RANK AT NEWCASTLE ONTO N | WCASTLE. | O VICTORIA RD, LEFT INTO CHATTERTON RD, INTO TOWN BUSH | | |
| | (GREYTOWN RE |), INTO CHURCH ST, RIGHT INTO OTTO ST, LEFT INTO PI | IETÉRMARIT | Z ST, INTO PINE ST TO CHURCH ST RANK NO 1. | | |
| 12.8 | | 0049545 - PIETERMARITZBURG - LADYSMITH (ASSOCIAT | | , | | |
| | INTO TOWN BUS | SH RD ONTO N3 NORTH BOUND ONTO N11 TO APPROVE | D TAXI RAN | | | |
| | | E: FROM APPROVED TAXI RANK AT LADYSMITH ONTO N [.])), INTO CHURCH ST, RIGHT INTO OTTO ST, LEFT INTO PI | | | | |

| | | transport | | GAZETTE |
|-------|---|---|--|---|
| 22 | | Department: | | LGKZNG46-2024-FEB |
| | | Transport Province of KwaZulu-Natal | | REGION: ALL |
| 12.9 | | | OURT (ASSOCIATION LIMIT: 11 VEHICLES PER D/ | AX0 |
| 12.9 | | | NTO CHURCH ST, RIGHT INTO WEST ST, RIGHT I | , |
| | INTO TOWN BUS | SH RD ONTO N3 NORTH BOUND, OFF R | AMP AT ESTCOURT SOUTH, ONTO R103 TO APP | ROVED TAXI RANK AT ESTCOURT. |
| | INBOUND ROUT AT BHAMBATHA 1. | E: FROM APPROVED TAXI RANK AT ES RD (GREYTOWN RD), INTO CHURCH S | TCOURT ONTO R 103 ONTO N3 SOUTH BOUND A T, RIGHT INTO OTTO ST, LEFT INTO PIETERMAR | AT ESCOURT SOUTH ON RAMP, ONTO OFF RAMP ITZ ST, INTO PINE ST TO CHURCH ST RANK NO |
| 12.10 | 2100GG2100191 | 0049547 - PIETERMARITZBURG - BERG | VILLE (ASSOCIATION LIMIT: MAXIMUM 6 VEHICLE | ES PER DAY) |
| | OUTBOUND ROU INTO TOWN BUS PIETERMARITZE | SH RD ONTO N3 NORTH BOUND, ONTO | NTO CHURCH ST, RIGHT INTO WEST ST, RIGHT IN R74 TO APPROVED TAXI RANK AT BERGVILLE, N | NTO VICTORIA RD, LEFT INTO CHATTERTON RD, NO PICK UP AND RETURN TO |
| | (GREYTOWN RE |), INTO CHURCH ST, RIGHT INTO OTTO | RGVILLE NO PICK UP ONTO R74 ONTO N3 SOUTI D ST, LEFT INTO PIETERMARITZ ST, INTO PINE ST | T TO CHURCH ST RANK NO 1. |
| 12.11 | | | RBERG VIA BULWER (ASSOCIATION LIMIT: MAXI | |
| | | | 1 ONTO CHURCH ST, LEFT ONTO KEAT ST, INTO TINUE ON R617 TO APPROVED TAXI RANK IN UN | |
| | BULWER TAXI R | | TO MR7 INTO EDENDALE RD, RIGHT INTO CHURC | K AT BULWER. NO DROP OFF, ONLY PICK UP AT CH ST, LEFT INTO EAST ST, LEFT INTO |
| 12.12 | 2100GG2100D51 | 0049551 - PIETERMARITZBURG - MATA | TIELE (ASSOCIATION LIMIT: MAXIMUM 20 VEHICL | LES PER DAY) |
| | RD, INTO RICHM INBOUND ROUT CAMPS DRIFT R | ST RANK NO. 2 ONTO CHURCH ST, LEF IOND RD, INTO R 56 INTO N2 BACK ON E: FROM APPROVED TAXI RANK AT MA D, RIGHT INTO EDENDALE RD, RIGHT I | T INTO KEAT ST, INTO EDENDALE RD, LEFT INTO FO R 56 TO APPROVED TAXI RANK AT MATATIELI TATIELE ONTO R 56 ONTO N2 ONTOR 56 INTO R NTO CHURCH ST, RIGHT INTO WEST ST, LEFT IN TO PIETERMARITZ ST, LEFT INTO PINE ST, TO CI | E. IICHMOND RD, INTO ALEXANDRA RD, LEFT INTO ITO LANGILEBALELE LEFT INTO OLD MARKET |
| 12.13 | 2100GG22068T0 | 0049557 - PIETERMARITZBURG - NEW H | HANOVER (ASSOCIATION LIMIT: MAXIMUM 10 VE | HICLES PER DAY) |
| | | | A RD ONTO R33 TO APPROVED TAXI RANK AT N | IEW HANOVER, NO PICK UP OF PASSENGERS |
| | | | W HANOVER NO PICK UP PASSENGERS ONTO R FT INTO EAST ST, RIGHT INTO CHURCH ST, INTO | |
| 12.14 | 2100GG2100E71 | 0049559 - PIETERMARITZBURG - MOOI | RIVER (ASSOCIATION LIMIT: MAXIMUM 10 VEHIC | CLES PER DAY) |
| | OUTBOUND RO | UTE: FROM DORPSRUIT TAXI TERMINA | L ONTO BHAMBATHA RD ONTO N3 NORTHBOUN | D TO APPROVED TAXI RANK AT MOOI RIVER. |
| | LEFT INTO PIET | | T INTO CHURCH ST, RIGHT INTO WEST ST, LEFT | THA RD INTO CHURCH ST, RIGHT INTO OTTO ST, INTO LANGALIBALELE ST LEFT INTO EAST ST, |
| 12.15 | 2100GG3100LI10 | 0049560 - PIETERMARITZBURG –UMTAT | A | |
| | OUTBOUND RO | | | |
| | INTO ALAN PAT | ST HANK NO. 3 IN LO OLD MARKET ST, ON ST, LEFT INTO ALEXANDRA RD, ON | INTO HENRIETTA ST, RIGHT INTO JABU NDLOVU TO RICHMOND RD ONTO R56, N2 SOUTH BOUND | D ST, LEFT INTO CHIEF ALBERT LUTHULI ST, D, TO APPROVED TAXI RANK AT UMTATA. |
| | INBOUND ROUT | E: | | |
| | RD, RIGHT ONT | | ORTH BOUND, ONTO R56 ONTO RICHMOND RD, II ST, RIGHT INTO WEST ST, LEFT INTO LANGALIB | |
| 12.16 | 2100GG2100GG | 00049562 - PIETERMARITZBURG – HARI | RISMITH | |
| | RD ONTO N3 NC | | | EFT INTO CHATTERTON RD, INTO TOWN BUSH |
| | | ED TAXI RANK AT HARRISMITH (NO PIC | K UP OF PASSENGERS) ONTO N3 SOUTH BOUN) ST, LEFT INTO PIETERMARITZ ST, INTO PINE ST | |
| 12.17 | | 0049563 - PIETERMARITZBURG- JOHAN | INESBURG | |
| | RD ONTO N3 NC TO WANDERER | ST RANK NO 2 ONTO CHURCH ST, RIG ORTH BOUND INTO M2 INTO RISSIK ST I S STREET TAXI RANK IN JOHANNESBUI | HT INTO WEST ST, RIGHT INTO VICTORIA RD, LE LEFT INTO JEPPE ST, RIGHT INTO SAUER ST, RIG RG. | |
| | | | NTO N3 INTO BHAMBATHA RD INTO CHURCH ST, F RANK NO 2 | RIGHT INTO OTTO ST, LEFT INTO |

| | | transport Department: Transport Province of KwaZulu-Natal | GAZETTE LGKZNG46-2024-FEB REGION: ALL |
|-------|---|---|--|
| 12.18 | 22068T22068T00 | 0049533 - PIETERMARITZBURG TO DURBAN | |
| | INTO ALAN PATC ALTERNATIVE O INTO CHIEF ALB RANK ON OLD M INBOUND ROUT ST, RIGHT INTO PIETERMARITZ S ST RANK NO 3. | ON ST ONTO N3, INTO OLD DUTCH RD, TO ALI INTBOUND ROUTE: FROM CHURCH ST RANK I IERT LUTHULI ST, INTO ALAN PATON ST ONTO IAIN RD IN PINETOWN, NO PICKING UP, FOLLO E: FROM ALICE STREET RANK DURBAN DIREC EAST ST, LEFT INTO PINE ST, LEFT INTO CHURCH S ST, LEFT INTO PINE ST, LEFT INTO CHURCH S | NO. 3 INTO OLD MARKET ST, INTO HENRIETTA ST, RIGHT INTO JABU NDLOVU ST, LEFT N3, ONTO M13, INTO OLD MAIN RD PINETOWN, DROP OFF PASSENGERS AT APPROVED DW OLD MAIN RD ONTO N3, INTO OLD DUTCH RD INTO ALICE STREET RANK DURBAN. CTLY ONTO N3 TAKE OFF RAMP AT BHAMBATHA RD (OLD GREYTOWN RD), INTO CHURCH INTO BOSHOFF ST RIGHT INTO CHURCH ST, RIGHT INTO OTTO ST, LEFT INTO T, RIGHT INTO WEST ST, LEFT INTO LANGALIBALELE ST, INTO OLD MARKET TO CHURCH |
| 12.19 | 2100GG21008Q1 | 0049542 - PIETERMARITZBURG - IXOPO (ASSO | DCIATION LIMIT: MAXIMUM 20 VEHICLES PER DAY) |
| | INTO ALAN PATO INBOUND ROUT RIGHT ONTO ED | ST RANK NO. 3 INTO OLD MARKET ST, INTO H ON ST, LEFT INTO ALEXANDRA RD, ONTO RICI E: FROM APPROVED TAXI RANK AT IXOPO ON | IENRIETTA ST, RIGHT INTO JABU NDLOVU ST, LEFT INTO CHIEF ALBERT LUTHULI ST, HMOND RD ONTO R56, TO APPROVED TAXI RANK AT IXOPO. ITO R 56 ONTO RICHMOND RD, INTO ALEXANDRA RD, LEFT INTO CAMPS DRIFT RD, INTO WEST ST, LEFT INTO LANGALIBALELE ST, LEFT INTO RETIEF ST LEFT INTO |
| 12.20 | 2100GG2100l910 | 0049543 - PIETERMARITZBURG - RICHMOND (A | SSOCIATION LIMIT: MAXIMUM 18 VEHICLES PER DAY) |
| | INTO ALAN PATO INBOUND ROUT RIGHT ONTO ED | ST RANK NO. 3 INTO OLD MARKET ST, INTO H ON ST, LEFT INTO ALEXANDRA RD, ONTO RICI E: FROM APPROVED TAXI RANK AT RICHMON | IENRIETTA ST, RIGHT INTO JABU NDLOVU ST, LEFT INTO CHIEF ALBERT LUTHULI ST, HMOND RD ONTO R56, TO APPROVED TAXI RANK AT RICHMOND. D ONTO R 56 ONTO RICHMOND RD, INTO ALEXANDRA RD, LEFT INTO CAMPS DRIFT RD, INTO WEST ST, LEFT INTO LANGALIBALELE ST, LEFT INTO RETIEF ST LEFT INTO |
| 12.21 | 2100GG21006S1 | 0049552 - PIETERMARITZBURG - GREYTOWN | (ASSOCIATION LIMIT: 25 VEHICLES PER DAY) |
| | OUTBOUND ROU | UTE: FROM DORPSPRUIT TAXI TERMINAL ONT | O BHAMBATHA RD ONTO R33 TO APPROVED TAXI RANK IN GREYTOWN. |
| | | | /N ONTO R33 ONTO BHAMBATHA RD INTO CHURCH ST, LEFT INTO WEST ST LEFT INTO H ST, INTO BHAMBATHA RD TO DORPSPRUIT TAXI TERMINAL. |
| 12.22 | 2100GG2207KA1 | 0049555 - PIETERMARITZBURG - KRANSKOP (| ASSOCIATION LIMIT: MAXIMUM 10 VEHICLES PER DAY) |
| | OUTBOUND ROU | UTE: FROM DORPSPRUIT TAXI TERMINAL ONT | O BHAMBATHA RD ONTO R33 ONTO R74 TO APPROVED TAXI RANK IN KRANSKOP. |
| | | | P ONTO R74 ONTO R33 ONTO BHAMBATHA RD INTO CHURCH ST, LEFT INTO WEST ST TO CHURCH ST, INTO BHAMBATHA RD TO DORPSPRUIT TAXI TERMINAL. |

| Sec. 1 | transport | | GAZETTE | | | |
|-------------|--|---|--|--|--|--|
| Z | Transport Province of KwaZulu-Natal | | REGION: ALL | | | |
| 1) | Application Number: APP0170321 | 2) | Gazette Number: LGKZNG46-2024-FEB | | | |
| 3) | Applicant: NE MALIMELA ID NO. 7809080563080 Association: PMBURG LONG DISTANCE TAXI ASSOCIATION | 4) | Applicant Address: PO BOX 240 WARTBURG 3233 | | | |
| 5) | Existing Licence Holder: SM MALIMELA ID NO. 7004025920088 | 6) | Existing Licence Holder Address: 10 THE OLIVERS 150 PIETERMARITZBURG STREET PIETERMARIZBURG 3201 | | | |
| 7) | Type of application: DECEASED TRANSFER | 8) | Operating Licence Number: LGKZN0403001474 | | | |
| 9) 11) | Vehicle Type: MINIBUS Region: UMGUNGUNDLOVU | 10) | 1 X 15 (SEATED) + 0 (STANDING) | | | |
| 11) 12.1 | 2100GG2207XJ10049536 - PIETERMARITZBURG - EMPANGENI (ASSOCIA | | | | | |
| | OUTBOUND ROUTE: FROM CHURCH ST RANK NO. 3 INTO OLD MARKET ST, INTO HENRIETTA ST, RIGHT INTO JABU NDLOVU ST, LEFT INTO CHIEF ALBERT LUTHULI ST, INTO ALAN PATON ST ONTO N3, ONTO N2 TAKE OFF RAMP AT MAIN RD (R34) EMPANGENI TO APPROVED TAXI RANK AT EMPANGENI. INBOUND ROUTE: FROM APPROVED TAXI RANK AT EMPANGENI DIRECTLY ONTO MAIN RD (R34) ONTO N2 ONTO N3 TAKE OFF RAMP AT BHAMBATHA RD (OLD GREYTOWN RD), INTO CHURCH ST, RIGHT INTO EAST ST, LEFT INTO PIETERMARITZ ST LEFT INTO BOSHOFF ST RIGHT INTO CHURCH ST, RIGHT INTO OTTO ST, LEFT INTO PIETERMARITZ ST, LEFT INTO PINE ST LEFT INTO CHURCH ST, RIGHT INTO WEST ST, LEFT INTO LANGALIBALELE ST, INTO OLD MARKET TO CHURCH ST RANK NO 3. | | | | | |
| 12.2 | 2100GG22065P10049537 - PIETERMARITZBURG - HAMMERSDALE (ASSOCIATION LIMIT: MAXIMUM 15 VEHICLES PER DAY) OUTBOUND ROUTE: FROM CHURCH ST RANK NO. 3 INTO OLD MARKET ST, INTO HENRIETTA ST, RIGHT INTO JABU NDLOVU ST, LEFT INTO CHIEF ALBERT LUTHULI ST, INTO ALAN PATON ST ONTO N3, TAKE OFF RAMP AT CATO RIDGE RIGHT ONTO P385 TO APPROVED TAXI RANK AT HAMMERSDALE. INBOUND ROUTE: FROM APPROVED TAXI RANK AT HAMMERSDALE DIRECTLY ONTO P 385 OTTO N3 TAKE OFF RAMP AT BHAMBATHA RD (OLD GREYTOWN RD), INTO CHURCH ST, RIGHT INTO EAST ST, LEFT INTO PIETERMARITZ ST LEFT INTO BOSHOFF ST RIGHT INTO CHURCH ST, RIGHT INTO OTTO ST, LEFT INTO PIETERMARITZ ST, LEFT INTO PINE ST, LEFT INTO CHURCH ST, RIGHT INTO WEST ST, LEFT INTO LANGALIBALELE ST, INTO OLD MARKET TO CHURCH ST RANK NO 3. | | | | | |
| 12.3 | 2100GG2100HE10049538 - PIETERMARITZBURG - PORT SHEPSTONE (ASSOCIATION LIMIT: MAXIMUM 8 VEHICLES PER DAY) OUTBOUND ROUTE: FROM CHURCH ST RANK NO. 3 INTO OLD MARKET ST, INTO HENRIETTA ST, RIGHT INTO JABU NDLOVU ST, LEFT INTO CHIEF ALBERT LUTHULI ST, INTO ALAN PATON ST ONTO N3, ONTO N2 SOUTH BOUND, TAKE OFF RAMP AT ORIBI TOLL PLAZA ONTO MAIN RD TO APPROVED TAXI RANK IN PORT SHEPSTONE, NO PICK UP AND RETURN TO PIETERMARITZBURG EMPTY. INBOUND ROUTE: FROM APPROVED TAXI RANK IN PORT SHEPSTONE NO PICK UP ONTO MAIN RD TO N2 NORTH BOUND AT ORIBI TOLL PLAZA, ONTO N3, TAKE OFF RAMP AT BHAMBATHA RD (OLD GREYTOWN RD), INTO CHURCH ST, RIGHT INTO EAST ST, LEFT INTO PIETERMARITZ ST LEFT INTO BOSHOFF ST, LEFT INTO LANGALIBALELE ST, INTO OLD MARKET TO CHURCH ST, RIGHT INTO PINE ST, LEFT INTO CHURCH ST, RIGHT INTO WEST ST, LEFT INTO LANGALIBALELE ST, INTO OLD MARKET TO CHURCH ST. | | | | | |
| 12.4 | 2100GG2209WC10049539 - PIETERMARITZBURG - ISIPINGO (ASSOCIATION LIMIT: MAXIMUM 10 VEHICLE PER DAY) OUTBOUND ROUTE: FROM CHURCH ST RANK NO. 3 INTO OLD MARKET ST, INTO HENRIETTA ST, RIGHT INTO JABU NDLOVU ST, LEFT INTO CHIEF ALBERT LUTHULI ST, INTO ALAN PATON ST ONTO N3, ONTO N2 SOUTH BOUND, TAKE OFF AMP AT R102 PROSPECTON RD, TO APPROVED TAXI RANK AT ISIPINGO. INBOUND ROUTE: FROM APPROVED TAXI RANK AT ISIPINGO ONTO PROSPECTON ROAD ONTO N2 NORTH BOUND, ONTO N3, TAKE OFF RAMP AT BHAMBATHA RD (OLD GREYTOWN RD), INTO CHURCH ST, RIGHT INTO EAST ST, LEFT INTO PIETERMARITZ ST INTO LEFT INTO BOSHOFF ST RIGHT INTO CHURCH ST, RIGHT INTO OTTO ST, LEFT INTO PIETERMARITZ ST, LEFT INTO CHURCH ST, RIGHT INTO WEST ST, LEFT INTO | | | | | |
| 12.5 | LANGALIBALELE ST, INTO OLD MARKET TO CHURCH ST RANK NO 3. 2100GG21009Z10049540 - PIETERMARITZBURG - KOKSTAD (ASSOCIATI | ON LIMIT: MA | XIMUM 15 VEHICLES PER DAY) | | | |
| | OUTBOUND ROUTE: FROM CHURCH ST RANK NO. 3 INTO OLD MARKET ST, INTO HENRIETTA ST, RIGHT INTO JABU NDLOVU ST, LEFT INTO CHIEF ALBERT LUTHULI ST, INTO ALAN PATON ST, LEFT INTO ALEXANDRA RD, ONTO RICHMOND RD ONTO R56, N2 SOUTH BOUND, TO APPROVED TAXI RANK IN KOKSTAD. INBOUND ROUTE: FROM APPROVED TAXI RANK IN KOKSTAD ONTO N2 NORTH BOUND, ONTO R 56 ONTO RICHMOND RD, INTO ALEXANDRA RD, LEFT INTO CAMPS DRIFT RD, RIGHT ONTO EDENDALE RD, RIGHT INTO CHURCH ST, RIGHT INTO WEST ST, LEFT INTO LANGALIBALELE ST, LEFT INTO RETIEF ST, LEFT INTO CHURCH ST TO CHURCH ST RANK NO 3. | | | | | |
| 12.6 | 2100GG3100LL10049541 - PIETERMARITZBURG - UMZIMKHULU (ASSOCIATION LIMIT: MAXIMUM 8 VEHICLES PER DAY) OUTBOUND ROUTE: FROM CHURCH ST RANK NO. 3 INTO OLD MARKET ST, INTO HENRIETTA ST, RIGHT INTO JABU NDLOVU ST, LEFT INTO CHIEF ALBERT LUTHULI ST, INTO ALAN PATON ST, LEFT INTO ALEXANDRA RD, ONTO RICHMOND RD ONTO R56, TO APPROVED TAXI RANK AT UMZIMKHULU. INBOUND ROUTE: FROM APPROVED TAXI RANK AT UMZIMKHULU ONTO R 56 ONTO RICHMOND RD, INTO ALEXANDRA RD, LEFT INTO CAMPS DRIFT RD, RIGHT ONTO EDENDALE RD, RIGHT INTO CHURCH ST, RIGHT INTO WEST ST, LEFT INTO LANGALIBALELE ST, LEFT INTO RETIEF ST LEFT INTO CHURCH ST TO CHURCH ST RANK NO 3. | | | | | |
| 12.7 | 2100GG2100F51049544 - PIETERMARITZBURG - NEWCASTLE (ASSOCIATION LIMIT: 15 VEHICLES PER DAY) OUTBOUND ROUTE: FROM CHURCH ST RANK NO 1. ONTO CHURCH ST, RIGHT INTO WEST ST, RIGHT INTO VICTORIA RD, LEFT INTO CHATTERTON RD, INTO TOWN BUSH RD ONTO N3 NORTH BOUND ONTO N11 TO APPROVED TAXI RANK AT NEWCASTLE. INBOUND ROUTE: FROM APPROVED TAXI RANK AT NEWCASTLE ONTO N11, ONTO N3 SOUTH BOUND INTO OFF RAMP AT BHAMBATHA RD (GREYTOWN RD), INTO CHURCH ST, RIGHT INTO OTTO ST, LEFT INTO PIETERMARITZ ST, INTO PINE ST TO CHURCH ST RANK NO 1. | | | | | |
| 12.8 | 2100GG2100BF10049545 - PIETERMARITZBURG - LADYSMITH (ASSOCIA | | | | | |
| | OUTBOUND ROUTE: FROM CHURCH ST RANK NO 1. ONTO CHURCH ST INTO TOWN BUSH RD ONTO N3 NORTH BOUND ONTO N11 TO APPROV INBOUND ROUTE: FROM APPROVED TAXI RANK AT LADYSMITH ONTO (GREYTOWN RD), INTO CHURCH ST, RIGHT INTO OTTO ST, LEFT INTO | ", RIGHT INTC ED TAXI RAN N11 ONTO N3 | WEST ST, RIGHT INTO VICTORIA RD, LEFT INTO CHATTERTON RD, K AT LADYSMITH. SOUTH BOUND, ONTO OFF RAMP AT BHAMBATHA RD | | | |

| | | transport | GAZETTE |
|-------|---|---|---|
| 22 | | Department: | |
| - 23 | | Transport | |
| | Addition SALIE | Province of KwaZulu-Natal | HEGION, ALL |
| 12.9 | | | OURT (ASSOCIATION LIMIT: 11 VEHICLES PER DAY) |
| | | | NTO CHURCH ST, RIGHT INTO WEST ST, RIGHT INTO VICTORIA RD, LEFT INTO CHATTERTON RD, AMP AT ESTCOURT SOUTH, ONTO R103 TO APPROVED TAXI RANK AT ESTCOURT. |
| | | | TCOURT ONTO R 103 ONTO N3 SOUTH BOUND AT ESCOURT SOUTH ON RAMP, ONTO OFF RAMP T, RIGHT INTO OTTO ST, LEFT INTO PIETERMARITZ ST, INTO PINE ST TO CHURCH ST RANK NO |
| 12.10 | 2100GG2100191 | 0049547 - PIETERMARITZBURG - BERG | VILLE (ASSOCIATION LIMIT: MAXIMUM 6 VEHICLES PER DAY) |
| | OUTBOUND RO INTO TOWN BUS PIETERMARITZE | SH RD ONTO N3 NORTH BOUND, ONTO | NTO CHURCH ST, RIGHT INTO WEST ST, RIGHT INTO VICTORIA RD, LEFT INTO CHATTERTON RD, R74 TO APPROVED TAXI RANK AT BERGVILLE, NO PICK UP AND RETURN TO |
| | | | RGVILLE NO PICK UP ONTO R74 ONTO N3 SOUTH BOUND ONTO OFF RAMP AT BHAMBATHA RD) ST, LEFT INTO PIETERMARITZ ST, INTO PINE ST TO CHURCH ST RANK NO 1. |
| 12.11 | 2100GG2100LP1 | 0049550 - PIETERMARITZBURG - UNDE | RBERG VIA BULWER (ASSOCIATION LIMIT: MAXIMUM 12 VEHICLES PER DAY) |
| | | | 1 ONTO CHURCH ST, LEFT ONTO KEAT ST, INTO EDENDALE RD INTO MR 7, LEFT INTO R 617 TINUE ON R617 TO APPROVED TAXI RANK IN UNDERBURG. |
| | BULWER TAXI F | | DERBURG ONTO R 617 TO APPROVED TAXI RANK AT BULWER. NO DROP OFF, ONLY PICK UP AT TO MR7 INTO EDENDALE RD, RIGHT INTO CHURCH ST, LEFT INTO EAST ST, LEFT INTO TERMINAL NO 1. |
| 12.12 | 2100GG2100D51 | 0049551 - PIETERMARITZBURG - MATA | TIELE (ASSOCIATION LIMIT: MAXIMUM 20 VEHICLES PER DAY) |
| | RD, INTO RICHM INBOUND ROUT CAMPS DRIFT F | ST RANK NO. 2 ONTO CHURCH ST, LEI MOND RD, INTO R 56 INTO N2 BACK ON TE: FROM APPROVED TAXI RANK AT MA RD, RIGHT INTO EDENDALE RD, RIGHT I | TT INTO KEAT ST, INTO EDENDALE RD, LEFT INTO CAMPS DRIFT RD, RIGHT INTO ALEXANDRA TO R 56 TO APPROVED TAXI RANK AT MATATIELE. ITATIELE ONTO R 56 ONTO N2 ONTOR 56 INTO RICHMOND RD, INTO ALEXANDRA RD, LEFT INTO NTO CHURCH ST, RIGHT INTO WEST ST, LEFT INTO LANGILEBALELE LEFT INTO OLD MARKET TO PIETERMARITZ ST, LEFT INTO PINE ST, TO CHURCH ST RANK NO 2. |
| 12.13 | 2100GG22068T0 | 0049557 - PIETERMARITZBURG - NEW | HANOVER (ASSOCIATION LIMIT: MAXIMUM 10 VEHICLES PER DAY) |
| | | | IA RD ONTO R33 TO APPROVED TAXI RANK AT NEW HANOVER, NO PICK UP OF PASSENGERS |
| | | | W HANOVER NO PICK UP PASSENGERS ONTO R33 ONTO BHAMBATHA RD INTO CHURCH ST, FT INTO EAST ST, RIGHT INTO CHURCH ST, INTO BHAMBATHA RD TO DORPSPRUIT TAXI |
| 12.14 | 2100GG2100E71 | 0049559 - PIETERMARITZBURG - MOOI | RIVER (ASSOCIATION LIMIT: MAXIMUM 10 VEHICLES PER DAY) |
| | OUTBOUND RO | UTE: FROM DORPSRUIT TAXI TERMINA | L ONTO BHAMBATHA RD ONTO N3 NORTHBOUND TO APPROVED TAXI RANK AT MOOI RIVER. |
| | LEFT INTO PIET | |)OI RIVER ONTO N3 SOUTHBOUND TO BHAMBATHA RD INTO CHURCH ST, RIGHT INTO OTTO ST, T INTO CHURCH ST, RIGHT INTO WEST ST, LEFT INTO LANGALIBALELE ST LEFT INTO EAST ST, NAL. |
| 12.15 | 2100GG3100LI10 | 0049560 - PIETERMARITZBURG –UMTAT | A |
| | OUTBOUND RO | | |
| | | | INTO HENRIETTA ST, RIGHT INTO JABU NDLOVU ST, LEFT INTO CHIEF ALBERT LUTHULI ST, TO RICHMOND RD ONTO R56, N2 SOUTH BOUND, TO APPROVED TAXI RANK AT UMTATA. |
| | INBOUND ROUT | | |
| | RD, RIGHT ONT | | NTH BOUND, ONTO R56 ONTO RICHMOND RD, INTO ALEXANDRA RD, LEFT INTO CAMPS DRIFT I ST, RIGHT INTO WEST ST, LEFT INTO LANGALIBALELE ST, LEFT INTO RETIEF ST LEFT INTO |
| 12.16 | 2100GG2100GG | 00049562 - PIETERMARITZBURG – HAR | RISMITH |
| | RD ONTO N3 NO | | |
| | INBOUND ROUT FROM APPROVI (GREYTOWN RE | ED TAXI RANK AT HARRISMITH (NO PIC | K UP OF PASSENGERS) ONTO N3 SOUTH BOUND ONTO OFF RAMP AT BHAMBATHA RD) ST, LEFT INTO PIETERMARITZ ST, INTO PINE ST TO CHURCH ST RANK NO 1. |
| 12.17 | 2100GG11008Z1 | 0049563 - PIETERMARITZBURG- JOHAN | INESBURG |
| | RD ONTO N3 NC | ST RANK NO 2 ONTO CHURCH ST, RIG | HT INTO WEST ST, RIGHT INTO VICTORIA RD, LEFT INTO CHATTERTON RD, INTO TOWN BUSH LEFT INTO JEPPE ST, RIGHT INTO SAUER ST, RIGHT INTO BREE ST, LEFT INTO WANDERERS ST RG. |
| | | | NTO N3 INTO BHAMBATHA RD INTO CHURCH ST, RIGHT INTO OTTO ST, LEFT INTO F RANK NO 2 |

| | | transport Department: Transport Province of KwaZulu-Natal | GAZETTE LGKZNG46-2024-FEB REGION: ALL |
|-------|--|---|--|
| 12.18 | 22068T22068T00 | 0049533 - PIETERMARITZBURG TO DURBAN | |
| | INTO ALAN PAT ALTERNATIVE C INTO CHIEF ALE RANK ON OLD M INBOUND ROUT ST, RIGHT INTO PIETERMARITZ ST RANK NO 3. | ON ST ONTO N3, INTO OLD DUTCH RD, TO ALIG JUTBOUND ROUTE: FROM CHURCH ST RANK N SERT LUTHULI ST, INTO ALAN PATON ST ONTO MAIN RD IN PINETOWN, NO PICKING UP, FOLLC TE: FROM ALICE STREET RANK DURBAN DIREC EAST ST, LEFT INTO PINE ST, LEFT INTO CHURCH S ST, LEFT INTO PINE ST, LEFT INTO CHURCH S | O. 3 INTO OLD MARKET ST, INTO HENRIETTA ST, RIGHT INTO JABU NDLOVU ST, LEFT N3, ONTO M13, INTO OLD MAIN RD PINETOWN, DROP OFF PASSENGERS AT APPROVED W OLD MAIN RD ONTO N3, INTO OLD DUTCH RD INTO ALICE STREET RANK DURBAN. TLY ONTO N3 TAKE OFF RAMP AT BHAMBATHA RD (OLD GREYTOWN RD), INTO CHURCH NTO BOSHOFF ST RIGHT INTO CHURCH ST, RIGHT INTO OTTO ST, LEFT INTO F, RIGHT INTO WEST ST, LEFT INTO LANGALIBALELE ST, INTO OLD MARKET TO CHURCH |
| 12.19 | 2100GG21008Q1 | 10049542 - PIETERMARITZBURG - IXOPO (ASSC | CIATION LIMIT: MAXIMUM 20 VEHICLES PER DAY) |
| | INTO ALAN PAT INBOUND ROUT RIGHT ONTO EE | ST RANK NO. 3 INTO OLD MARKET ST, INTO H ON ST, LEFT INTO ALEXANDRA RD, ONTO RICH E: FROM APPROVED TAXI RANK AT IXOPO ON | ENRIETTA ST, RIGHT INTO JABU NDLOVU ST, LEFT INTO CHIEF ALBERT LUTHULI ST, IMOND RD ONTO R56, TO APPROVED TAXI RANK AT IXOPO. TO R 56 ONTO RICHMOND RD, INTO ALEXANDRA RD, LEFT INTO CAMPS DRIFT RD, INTO WEST ST, LEFT INTO LANGALIBALELE ST, LEFT INTO RETIEF ST LEFT INTO |
| 12.20 | 2100GG2100I910 | 0049543 - PIETERMARITZBURG - RICHMOND (A | SSOCIATION LIMIT: MAXIMUM 18 VEHICLES PER DAY) |
| | INTO ALAN PAT INBOUND ROUT RIGHT ONTO EE | ST RANK NO. 3 INTO OLD MARKET ST, INTO H ON ST, LEFT INTO ALEXANDRA RD, ONTO RICH E: FROM APPROVED TAXI RANK AT RICHMONI | ENRIETTA ST, RIGHT INTO JABU NDLOVU ST, LEFT INTO CHIEF ALBERT LUTHULI ST, IMOND RD ONTO R56, TO APPROVED TAXI RANK AT RICHMOND. 0 ONTO R 56 ONTO RICHMOND RD, INTO ALEXANDRA RD, LEFT INTO CAMPS DRIFT RD, INTO WEST ST, LEFT INTO LANGALIBALELE ST, LEFT INTO RETIEF ST LEFT INTO |
| 12.21 | 2100GG21006S1 | 0049552 - PIETERMARITZBURG - GREYTOWN (| ASSOCIATION LIMIT: 25 VEHICLES PER DAY) |
| | OUTBOUND RO | UTE: FROM DORPSPRUIT TAXI TERMINAL ONT | O BHAMBATHA RD ONTO R33 TO APPROVED TAXI RANK IN GREYTOWN. |
| | | | N ONTO R33 ONTO BHAMBATHA RD INTO CHURCH ST, LEFT INTO WEST ST LEFT INTO I ST, INTO BHAMBATHA RD TO DORPSPRUIT TAXI TERMINAL. |
| 12.22 | 2100GG2207KA1 | 10049555 - PIETERMARITZBURG - KRANSKOP (| ASSOCIATION LIMIT: MAXIMUM 10 VEHICLES PER DAY) |
| | OUTBOUND RO | UTE: FROM DORPSPRUIT TAXI TERMINAL ONT | O BHAMBATHA RD ONTO R33 ONTO R74 TO APPROVED TAXI RANK IN KRANSKOP. |
| | | | ONTO R74 ONTO R33 ONTO BHAMBATHA RD INTO CHURCH ST, LEFT INTO WEST ST O CHURCH ST, INTO BHAMBATHA RD TO DORPSPRUIT TAXI TERMINAL. |

| | | transport | | GAZETTE | |
|------|--|---|--|--|--|
| 23 | | Department: | | | |
| 1 | | Transport | | LGKZNG46-2024-FEB | |
| ~ | | Province of KwaZulu-Natal | | REGION: ALL | |
| 1) | Application Num | nber: APP0170325 | 2) | Gazette Number: LGKZNG46-2024-FEB | |
| 3) | Applicant: S ND | | 4) | Applicant Address: | |
| | ID NO. 88060553 Association: MI | DLANDS TAXI ASSOCIATION | | P.Ö. BOX 813 HOWICK 3291 | |
| 5) | Existing Licence ID NO. NOT APP | e Holder: NOT APPLICABLE LICABLE | 6) | Existing Licence Holder Address: NOT APPLICABLE | |
| 7) | Type of applicat | ion: NEW OPERATING LICENCE | 8) | Operating Licence Number: NOTAVAILABLE | |
| 9) | Vehicle Type: M | INIBUS | 10) | 1 X 15 (SEATED) + 0 (STANDING) | |
| 11) | Region: UMGUN | IGUNDLOVU | | | |
| 12.1 | 22068322068T10 | 051237 - MPOPHOMENI TO PIETERMARITZBURG | | | |
| | | | | NTO (R617) BOSTON ROAD AND THEN PROCEED TILL TURN 2) TO MASUKWANE TAXI RANK IN PIETERMARITZBURG. | |
| | FROM MASUKWANE TAXI RANK, TURN LEFT INTO (M70) CHURCH STREET, TURN LEFT TO JOIN (N3) FREEWAY (WEST BOUND) AND THEN PROCEED TILL HOWICK AND UNDERBERG OFF RAMP, AT THE STOP SIGN, TURN LEFT INTO (R617) BOSTON ROAD AND THEN OPERATE AS PER FORWARD ROUTE BACK TO MPOPHOMENI. | | | | |
| | BOSHOFF STRE | | SSENGERS ONL | ROAD AND CHURCH STREET, BUT AT SELGRO CENTRE ALONG Y AND CONVEY THEM TO MASUKWANE TAXI RANK FREE OF IE TAXI STOPS DESIGNATED BY THE MUNICIPALITY. | |
| 12.2 | 22068A22068300 | 051236 - HOWICK TO MPOPHOMENI | | | |
| | PASS THE FOLL ROAD, TURN RIC STORES, TUMBL CHRIS HANI HIG PASS MPOPHON | OWING LOCATIONS SARMCOL, MIDLANDS HOSPITAL 3HT AT TRAFFIC LIGHTS AT MERRIVALE SHELL SERV .E ROAD, EMAKANINI, N.P.B. AND THEN TURN RIGHT HWAY THEN TURN LEFT INTO MHLONGO ROAD AT S | . (ENKAMBINI), (/ICE STATION, T INTO MANDELA T. ANNE TRANS TILL PASS TRAN | ARD STREET, TURN RIGHT INTO R103 MAIN STREET AND THEN GREENFIELD, ESOKENI AND THEN PROCEED INTO ZEEDERBERG URN RIGHT INTO R617 BOSTON ROAD AND THEN PASS SATAN HIGHWAY, TURN RIGHT INTO TAMBO ROAD, TURN LEFT INTO ITS TAXI RANK, TURN RIGHT INTO MANDELA HIGHWAY THEN ISITS TAXI RANK AT ANGLICAN CHURCH THEN PROCEED TO | |
| | FROM WARD 8 (EMASHINGENI), MPOPHOMENI CEMENTARY AND EBUMNANDINI OPERATE ALONG MANDELA HIGHWAY TILL PASS MPOPHOMENI TAA RANK AND EMHLANGENI THEN TURN RIGHT INTO (R617) BOSTON ROAD AND THEN FOLLOW FORWARD ROUTE TILL CROSS UMNGENI BRIDGE AND THEN TURN LEFT INTO MORLING STREET, TURN RIGHT INTO SOMME STREET TAXI RANK THEN PROCEED STRAIGHT CROSS HARVARD STREET, BEI STREET AND THEN TURN LEFT INTO MAIN STREET PASS HALFWAY TOYOTA, MINI MARKET, ROMAN CATHOLIC CHURCH, SUNFILLD AND THEN TURN LEFT INTO GREENDALE SHOPPING CENTRE AND THEN RETURN ALONG MAIN STREET TAIL TURN LEFT INTO GUSH AVE AT MINI MARKET, TURN RIGH INTO MARE STREET, TURN RIGHT INTO KARLOOF ROAD AND PROCEED LEFT INTO MAIN STREET AND TURN RIGHT INTO MORLING STREET AND TURN INTO SOMME STREET, TAXI RANK. | | | | |
| 12.3 | 22068A22068G00 | 0051239 - HOWICK TO MOUNT WEST. | | | |
| | FROM BELL STR SERVICE STATIC | | ET AND THEN O | PERATE AS PER FORWARD ROUTE BACK TO MOUNT WEST BP | |
| | RETURN ROUTE: FROM MOUNT WEST BP SERVICE STATION PROCEED ALONG (P165) AND THEN PASS THE FOLLOWING LOCATIONS: GREEN FARM, ARLINGTON SAWMILL, AND THEN PROCEED INTO (P165) CURRY POST ROAD PASS BALGOWAN TURN OFF CURRY'S POST STORE, CURRY'S POST LODGE, MULBERRY HILL GUEST HOUSE, FAIR FIELD TURN OFF, OLD HALLWEL HOTEL, GROUNDCOVER, D369, D287 AND THEN TURN LEFT INTO (R103) MAIN STREET PROCEED TILL TURN RIGHT INTO SOMME STREET AND TURN LEFT INTO BELL STREET LEADING TO BELL STREET TAXI RANK (OPPOSITE HOWICK FALLS GARAGE. | | | | |
| | | CTION FROM PICKING UP AND SETTING DOWN ON FO ROUTE ONLY AT TAXI STOPS DESIGNATED BY THE | | ETURN JOURNEY, BUT PASSENGERS TO BE PICKED UP DROPPED | |
| 12.4 | 22068A22068T10 | 051238 - HOWICK TO HILTON COLLEGE | | | |
| | ROUTE (2) TILL (| TREET TAXI RANK IN HOWICK TURN RIGHT INTO HAI CEDARA INTERCHANGE AND TURN INTO (R103) OLD ROCEED TILL HILTON COLLEGE MAIN ENTRANCE. | RVARD STREET HOWICK ROAD | , TURN RIGHT INTO (R103) MAIN STREET AND THEN OPERATE AS AND TURN LEFT INTO (M80) HILTON AVENUE PASS HILTON | |
| | FROM HILTON COLLEGE (MAIN ENTRANCE) PROCEED ALONG (M80) HILTON AVENUE TILL TURN RIGHT INTO (R103) OLD HOWICK ROAD AND TURN LEFT TO JOIN (N3) FREEWAY (WEST BOUND) AND THE PROCEED TILL HOWICK AND UNDERBERG OFF RAMP AT THE STOP SIGN TURN RIGHT INTO ZEERDERBERG ROAD AND THEN OPERATE AS PER FORWARD ROUTE TILL CROSS UMNGENI BRIDGE AND TURN LEFT INTO MORLING STREET, TURN RIGHT INTO SOMME STREET TAXI RANK AND THEN OPERATE AS PER RETURN ROUTE OF (1.1) TO THE AFFECTED AREAS | | | | |

| | | transport Department: Transport Province of KwaZulu-Natal | | GAZETTE LGKZNG46-2024-FEB REGION: ALL |
|------|---|---|---|---|
| 1) | Application Nun | nber: APP0170389 | 2) | Gazette Number: LGKZNG46-2024-FEB |
| 3) | Applicant: ML S ID NO. 63010212 Association: MH | | 4) | Applicant Address: P.O BOX 339 LADYSMITH 3370 |
| 5) | Existing Licence ID NO. 59062657 | e Holder: MC SITHOLE /11088 | 6) | Existing Licence Holder Address: P.O BOX 39 LADYSMITH 3370 |
| 7) | Type of applicat LICENCE | ion: DECEASED TRANSFER AND NEW OPERATING | 8) | Operating Licence Number: LGKZN0303000950 |
| 9) | Vehicle Type: M | INIBUS | 10) | 1 X 15 (SEATED) + 0 (STANDING) |
| 11) | Region: UTHUK | ELA | | |
| 12.1 | FROM MHLUMA HLONYANA, STF SCHOOL, LADYS NHLALAKAHLE N ROAD, TURN LE STREET, INTO G CONVENT STRE | MITH ROAD, TURN LEFT EZINKÅNTOLO, KWA SHEZI RESIDI INSSION, BACK TO LADYSMITH ROAD, TURN RIGHT MAHL FT TO HELPMEKAAR ROAD, TURN LEFT TO N11 TO SHEPST IROUP, BACK TO HYDE STREET AND FAIRDOUGH STREET, ET (DROP OFF), TURN RIGHT TO MURCHISON STREET, TUR | ENGERS ENTS, FI ABATHIN ONE RC TURN L TURN L | MHLONGAMVULA, LUDIMBI PRIMARY SCHOOL, TURN LEFT S ALLOWED) KWAMANKANDANE, TO NTOKOZWENI PRIMARY ROM EZINKANTOLO BACK TO LADYSMITH ROAD, TURN RIGHT II RESIDENTS NEAR HADEBE RESIDENTS, BACK TO LADYSMITH AD, TURN LEFT TO FAIRDOUGH STREET TURN RIGHT TO HYDE EFT TO EGERTON DRIVE, TURN RIGHT TO DIAMANA STREET, TO ALEXANDRA STREET, TURN RIGHT TO LYLLE STREET, TO ID INTO ILLING ROAD TAXI RANK AND RETURN ALONG THE SAME |

| ð | transport Department: | | | |
|------|--|--|--|--|
| 4 | Transport Province of KwaZulu-Natal | | REGION: ALL | |
| 1) | Application Number: APP0170399 | 2) | Gazette Number: LGKZNG46-2024-FEB | |
| 3) | Applicant: L MJILO ID NO. 8006156093089 Association: UMZIMKULU UNCEDO SERVICE TAXI ASSOCIATI | 4) ION | Applicant Address: P O BOX 46 CREIGHTON 3263 | |
| 5) | Existing Licence Holder: NOT APPLICABLE ID NO. NOT APPLICABLE | 6) | Existing Licence Holder Address: NOT APPLICABLE | |
| 7) | Type of application: NEW OPERATING LICENCE | 8) | Operating Licence Number: NOTAVAILABLE | |
| 9) | Vehicle Type: MINIBUS | 10) | 1 X 15 (SEATED) + 0 (STANDING) | |
| 11) | Region: HARRY GWALA | | | |
| 12.1 | 3100LL21009Z10047056 - FROM UMZIMKULU TAXI RANK TURN RIGHT PROCEED AND PASS RIETVLEI LOCATION PROCEED AND PASS NG PROCEED AND JOIN HOPE STREET TURN RIGHT JOIN DOWER STRE | QUMARHENI JU | CTION PROCEED AND TURN RIGHT JOIN R56, PASS WIMPY | |
| 12.2 | 320AIL12059J10047061 - RIVERSIDE TO JOHANNESBURG. | | | |
| | FROM UMZIMKHULU RIVERSIDE TAXI RANK PASS CREIGHTON JOIN PROCEED TURN LEFT JOIN N3 PASS MOOI RIVER PASS TUGELA TO VILLIERS PLAZA PROCEED AND PASS GROOTVLEI PROCEED AND P THERE ARE DROP-OFFS PROCEED AND JOIN N3 PROCEED AND TU JOIN HARROW ROAD THROUGH COMMISSIONER STREET PROCEED STREET, TRUMP STREET TURN RIGHT TO (WEST GATE) SELBY, MAI PILISO STREET PROCEED AND JOIN BREE STREET. THERE ARE DR DE VILLIERS STREET TURN LEFT JOIN WANDERERS STREET PROCE | DLL PLAZA PROC PASS DE HOEK T RN LEFT JOIN M D AND TURN RIG RTIN STREET. T OP-OFFS PROC | EED PASS VAN RENEEN, MONTROSË HARRISMITH, WARDEN, OLL PLAZA HEIDELBERG TURN LEFT TO VOLSOORUS TAXI RANK. 12 TURN LEFT TO CITY DEEP. THERE ARE ORO-OFFS PROCEED 14T JOIN RISSIK STREET PROCEED TURN RIGHT JOIN DE VILLIERS HERE ARE DROP-OFFS PROCEED AND TURN LEFT JOIN MEMI EED TURN LEFT JOIN RISSIK STREET PROCEED TURN NIGHT JOIN | |
| 12.3 | | | | |
| 12.4 | 320AIL22068T10047058 - FROM:UMZIMKULU RIVERSIDE TO DESTINA ROAD PROCEED AND PASS CREIGHTON PROCEED AND JOIN R612 ALEXANDER ROAD PROCEED AND TURN LEFT JOIN CHIEF ALBERT BOSCHOFF STREET TURN LEFT TO PIETERMARIZBURG TAXI RANK | PROCEED AND | JOIN R56 PROCEED AND PASS RICHMOND PROCEED AND JOIN | |
| 12.5 | 320AIL2206L510047060 - FROM UMZIMKULI RIVERSIDE TO DESTINATION: DURBAN FROM UMZIMKULU RIVERSIDE TAXI RANK JOIN T8 PROCEED PASS CREIGHTON AND JOIN R612 TURN RIGHT PROCEED PASS R612 TURN RIGHT PROCEED PASS IXOPO TURN LEFT JOIN 856 PROCEED PASS RICHMOND PROCEED AND TURN TO UMLAZI ROAD PROCEED AND JOIN N3 AND PASS COMPERDOWN PROCEED AND TURN LEFT TO RICHMOND ROAD DROP- OFF AND PROCEED TURN RIGHT TO CROMPTON ROAD, TURN LEFT TO M13 PROCEED TO JOIN N3 PROCEED TURN RIGHT TO BEREA ROAD AND TURN LEFT JOIN WEST STREET TURN LEFT TO DURBAN THEATRE LANE AND RETURN ON THE SAME ROUTE. NB.THERE ARE DROP - OFFS ALONG THE WAY. | | | |
| 12.6 | 320AIL3100LL00047052 - UMZIMKULU(RIVERSIDE) TO DESTINATION: PROCEED AND PASS MALENE SAW MILL PROCEED AND CROSS NG PROCEED AND CROSS UMZIMKULU BRIDGE PROCEED PASS MOND LOCATION PROCEED AND PASS NCOMANI HIGH SCHOOL PROCEED RETURN ON THE SAME ROUTE. | WANGWANE BF | NIDGE PROCEED AND PASS SANYONGWANA HIGH SCHOOL ROCEED TURN RIGHT JOIN T52 PROCEED AND PASS MAHEHLE | |
| 12.7 | 320AIL31000500047053 - UMZIMKULU (RIVERSIDE) TO DESTINATION MALENGE SAW MILL PROCEED AND CROSS NGWANGWANE BRIDGI UMZIMKULU BRIDGE PROCEED AND PASS MONDI PROCEED AND P, AND PASS TREATED TIMBER PROCEED AND PASS ESKOM PROCEE LEFT TO IXOPO TAXI RANK AND RETURN ON THE SAME ROUTE.NB: | E PROCEED AND ASS CREIGHTOI D CLOVER SA P | D PASS SONYONGWANA HIGH SCHOOL PROCEED AND CROSS N PROCEED AND PASS MEALIES FACTORY JOIN R612 PROCEED ROCEED AND TURN RIGHT JOIN MARGARET ROAD AND TURN | |

| | | transport Department: Transport Province of KwaZulu-Natal | | GAZETTE LGKZNG46-2024-FEB REGION: ALL |
|------|--|---|-----|---|
| 1) | Application Nun | nber: APP0170426 | 2) | Gazette Number: LGKZNG46-2024-FEB |
| 3) | Applicant: BB Z. ID NO. 58012257 Association: DA | | 4) | Applicant Address: WARD 11 MUDEN OSHIKISHINI AREA MUDEN 3251 |
| 5) | Existing Licence ID NO. NOT APF | e Holder: NOT APPLICABLE PLICABLE | 6) | Existing Licence Holder Address: NOT APPLICABLE |
| 7) | Type of applicat | ion: NEW OPERATING LICENCE | 8) | Operating Licence Number: LGKZN0403001933 |
| 9) | Vehicle Type: M | INIBUS TAXI | 10) | 1 X 9-16 (SEATED) + 0 (STANDING) |
| 11) | Region: UMGUN | IGUNDLOVU | | |
| 12.1 | INBOUND: FROM | 0049464 - DALTON TO DURBAN 1 DALTON RANK NO.1 (KPX0051) VIA P503, P63, P OM DURBAN VIA N3, OHRTMANN, GREYTOWN, M | | |
| 12.2 | 23800Y2100H300049462 - DALTON TO PIETERMARITZBURG INBOUND FROM: DALTON – RANK NO.1 (KPX0051) VIA P503, P36, MR52, P424, MR6, GREYTOWN, CHURCH, OLD MARKET TO LONGMARKET - ADJACENT CAPITAL CENTRE CAR PARK RANK NO.4, (KPC0083). OUTBOUND: FROM LONGMARKET STREET - ADJACENT CAPITAL CENTRE CAR PARK NO.4 (KPC0083), VIA LONGMARKET, EAST, CHURCH, GREYTOWN, MR6, P424, MR25, P36, P503 TO DALTON RANK NO.4 (KPX0051). | | | |
| 12.3 | 2100H32202C710049463 - DALTON TO GREYTOWN INBOUND: FROM GREYTOWN AND JOHANNESBURG VIA P342, P159, MR6, (GREYTOWN - P12, P294, N3) TO GREYTOWN AND JOHANNESBURG. OUTBOUND: FROM GREYTOWN AND JOHANNESBURG VIA (N3, P294, P12 – GREYTOWN) MR6, P159, P342 TO DALTON (KPX0051). | | | |
| 12.4 | INBOUND: FROM | 0049465 - DALTON TO TONGAAT I DALTON RANK NO. 1 (KPX0051) VIA P581, P156, OM TONGAAT VIA (P2-2), MR25, P181 TO DALTON | | |

| 3) Ai 3) ID 4 5) E: 5) ID 7) Ty 9) Ve | oplicant: SM B NO. 56111803 | | 2) 4) | GAZETTE LGKZNG46-2024-FEB REGION: ALL Gazette Number: LGKZNG46-2024-FEB |
|---|--|--|--|---|
| 3) A ID A 5) E ID 7) T 9) V | oplicant: SM B NO. 56111803 ssociation: DU | Transport Province of KwaZulu-Natal ber: APP0170428 UTHELEZI 32081 | | REGION: ALL |
| 3) A ID A 5) E ID 7) T 9) V | oplicant: SM B NO. 56111803 ssociation: DU | ber: APP0170428 UTHELEZI 32081 | | |
| 3) A ID A 5) E ID 7) T 9) V | oplicant: SM B NO. 56111803 ssociation: DU | UTHELEZI 32081 | | Gazette Number: I GK7NG46-2024-FEB |
| 5) E: 5) E: 10 7) Ty 9) Ve | NO. 56111803 ssociation: DU | 32081 | 4) | ducente Humber: Eartzina io Eden i Eb |
| A: 5) E: 10 7) Ty 9) Ve | ssociation: DU | | | Applicant Address: P O BOX 1264 |
| 7) T <u>y</u> 9) Ve | | | | DUNDEE |
| 7) T <u>y</u> 9) Ve | | | c) | 3000 Existing Licence Holder Address: |
| 9) Ve | | | 6) | NOT APPLICABLE |
| -, | /pe of applicat | ion: NEW OPERATING LICENCE | 8) | Operating Licence Number: NOTAVAILABLE |
| 11) R | ehicle Type: M | INIBUS | 10) | 1 X 15 (SEATED) + 0 (STANDING) |
| | egion: UMZINY | 'ATHI | | |
| 12.1 | 21004P21003Q10 | 047348 - DUNDEE TO POMEROY (VIA HELPMEKAAF | R) | |
| | PROCEED ALON R33 TO POMERO ALONG THE FOR | G VICTORIA STREET, LEFT INTO WILSON STREET ()Y, TURN INTO SHEPSTONE STREET, PROCEED AL WARD ROUTE IN REVERSE. | (R33), PROCEED | ITH STREET, TURN RIGHT INTO VICTORIA STREET (R68), ALONG WILSON STREET, FOLLOW R33 TO HELPMEKAAR, FOLLOW E STREET, TURN LEFT INTO POMEROY TAXI RANK AND RETURN |
| 12.2 | 21004P21004Q00 | 047605 - DUNDEE TO JOHANNESBURG: | | |
| | Johannesburg Street, proce Street, turn L Nto Wandere Forward Rout Alternative R N3 Towards Jo Proceed With | a, TURN RIGHT INTO M2, PROCEED WITH M2 OFFR ED WITH END STREET OFFRAMP INTO ANDERSON EFT INTO COMMISSIONER STREET (R24), TURN RI RS STREET, TURN LEFT INTO NOORD STREET (JOH E IN REVERSE. OUTE 2: FROM DUNDEE TAXI RANK PROCEED AS F HANNESBURG, FOLLOW N3 TO JOHANNESBURG, SIEMERT ROAD, INTO END STREET, INTO ANDERS | AMP INTO SIEME I STREET, PROCE GHT INTO RISSIK HANNESBURG RA PER ROUTE ABOV TURN RIGHT INTO ON STREET, TUF | ABOVE UP TO N3 AT HEIDELBERG, FOLLOW N3 TO FRT ROAD (M31), PROCEED WITH SIEMERT ROAD, INTO END EED WITH ANDERSON STREET, TURN RIGHT INTO NUGGET STREET (M9), TURN RIGHT INTO DE VILLIERS STREET, TURN LEFT NILWAY TAXI RANK), OFFLOAD, LOAD AND RETURN ALONG THE VE UP TO N3 AT HEIDELBERG. AT HEIDELBERG TURN RIGHT INTO D M2, PROCEED WITH M2 OFFRAMP INTO SIEMERT ROAD (M31), IN RIGHT INTO NUGGET STREET, TURN RIGHT INTO O D M2, PROCED WITH M2 OFFRAMP INTO SIEMERT ROAD (M31), IN RIGHT INTO NUGGET STREET, TURN RIGHT INTO D M2000000000000000000000000000000000000 |
| | TURN LEFT INTO REVERSE. | NOORD STREET (JOHANNESBURG RAILWAY STAT | | T INTO DE VILLIERS STREET, TURN LEFT WANDERERS STREET, OFFLOAD, LOAD AND RETURN ALONG FORWARD ROUTE |
| | | 047596 - DUNDEE TO NKANDLA | | |
| | PROCEED ALON | G VICTORIA STREET (R68), FOLLOW R68/R33, TURN | N RIGHT INTO R6 | ITH STREET, TURN RIGHT INTO VICTORIA STREET (R68), 8 FOLLOW R68 TO NQUTHU, TURN RIGHT AT NQUTHU (R68), RIGHT R RETURN ALONG THE FORWARD ROUTE IN REVERSE. |
| 12.4 | 21004P2100BF10 | 047597 - DUNDEE TO NQUTU | | |
| | PROCEED ALON | G VICTORIA STREET (R68), FOLLOW R68/R33, TURN | N RIGHT INTO R6 | ITH STREET, TURN RIGHT INTO VICTORIA STREET (R68), 8 FOLLOW R68 TO NQUTHU, TURN RIGHT AT NQUTHU (R68/P54), NK, OFFLOAD, LOAD AND ALONG THE FORWARD ROUTE IN |
| | BETWEEN DUND | AND SETTING DOWN OF PASSENGERS ON THIS R DEE TAXI ASSOCIATION AND NOUTHU TAXI ASSOCI Y ONLY BE ALLOCATED TO THOSE MEMBERS AND | ATION DATED 20 | CONDUCTED STRICTLY AND IN ACCORDANCE WITH AGREEMENT 06. 01. 03. IICH SPECIFICALLY APPLICATION HAVE BEEN MADE AND |
| 12.5 | 21004P2100F510 | 047349 - DUNDEE TO DANNHAUSER | | |
| | PROCEED ALON R621, PROCEED | G VICTORIA STREET (R68), TURN INTO KARL LAND | MAN, PROCEED | ITH STREET, TURN RIGHT INTO VICTORIA STREET (R68), ALONG KARL LANDMAN STREET, FOLLOW R68 TURN RIGHT INTO , ACROSS THE BRIDGE INTO DANNHAUSER, TURN LEFT INTO MAIN IN ALONG THE FORWARD ROUTE IN REVERSE. |
| 12.6 | 21004P2100F610 | 047346 - DUNDEE TO NEWCASTLE | | |
| | PROCEED ALON NTO R621 PROC TO NEWCASTLE | G VICTORIA STREET (R68), TURN RIGHT INTO KARI CEED ALONG R621 TO HATTINGSPRUIT, FOLLOW RU OFF RAMP, LEFT TO NEWCASTLE (ALLEN STREET | L LANDMAN STRE 621 TO DANNHAU (), PROCEED ALC | ITH STREET, TURN RIGHT INTO VICTORIA STREET (R68), EET, PROCEED ALONG KARL LANDMAN, FOLLOW R68 TURN RIGHT ISER, FOLLOW R621 TO N11, TURN RIGHT INTO N11, FOLLOW N11 ING ALLEN STREET TURN LEFT INTO TERMINUS STREET, OFFLOAD, LOAD AND RETURN ALONG THE FORWARD ROUTE IN |
| 12.7 | 21004P2100FF10 | 047595 - DUNDEE TO SITHEMBILE TOWNSHIP, GLE | NCOE | |
| | PROCEED ALON R614, PROCEED | | L LANDMAN STRE | ITH STREET, TURN RIGHT INTO VICTORIA STREET (R68), EET, PROCEED ALONG KARL LANDMAN STREET, TURN LEFT INTO AUTUROF COTPECT A DODOG MAN OTDECT TO OTUPINE TO |

| K | | | |
|-------|---|--|--|
| | | transport | GAZETTE |
| 9 | | Department: | LGKZNG46-2024-FEB |
| - 4 | | Transport Province of KwaZulu-Natal | REGION: ALL |
| 1 | | | |
| 12.8 | | 00047599 - DUNDEE TO ANNIEVILLE | |
| | PROCEED ALO | TAXI RANK TURN RIGHT INTO SMITH STREET, PR NG VICTORIA STREET (R68), TURN RIGHT INTO KA TO R621 PROCEED ALONG R621 TO HATTINGSPRI | DCEED ALONG SMITH STREET, TURN RIGHT INTO VICTORIA STREET (R68), RL LANDMAN STREET, PROCEED ALONG KARL LANDMAN STREET, FOLLOW R68 JIT, FOLLOW R621 TO DANNHAUSER, FOLLOW R621, TURN RIGHT INTO P38, , OFFLOAD, LOAD AND RETURN ALONG THE FORWARD ROUTE IN REVERSE. |
| | | IO PICK UP ALLOWED AT ANNIVILLE AS PER THE IN | ISTRUCTION OF DUNDEE TAXI ASSOCIATION. |
| | PROCEED ALO STREET, PROC | TAXI RANK TURN RIGHT INTO SMITH STREET, PRONG VICTORIA STREET (R68), TURN LEFT INTO BRO | DCEED ALONG SMITH STREET, TURN RIGHT INTO VICTORIA STREET (R68), WNING STREET, PROCEED ALONG BROWNING STREET, TURN RIGHT INTO UNION YLL STREET, PROCEED ALONG ARGYLL STREET TO P272 FOLLOW P272 TO TURN ALONG FORWARD ROUTE IN REVERSE. |
| 12.9 | 2202DH21004R1 | 10050923 - DUNDEE TO DURBAN ALTERNATIVE RO | UTE |
| | MAIN ROAD (M3 MAIN ROAD M3 INTO J. S. MAR DUTCH ROAD (I (M4) TURN LEF | 31), TURN RIGHT INTO MOODLE STREET PINETOW 1, PROCEED WITH OLD MAIN ROAD, TURN RIGHT I WICK HIGHWAY (M13), PROCEED WITH J. S. MARW M13), PROCEED WITH OLD DUTCH ROAD STRAIGH T INTO ALBERT STREET, THEN UMGENI ROAD, TUF URN AS PER RETURN ROUTE BELOW AND THE RE | EED WITH N3 TO CATO RIDGE, ALONG N3 OFF RAMP INTO M13, PROCEED WITH OLD N, AND OFFLOAD ONLY. PROCEED WITH MOODLE STREET, TURN RIGHT INTO OLD NTO STAPPLETON ROAD (M5) PROCEED WITH STAPPLETON ROAD (M5), TURN LEFT ICK HIGHWAY (M13) ONRAMP, INTO N3, PROCEED WITH N3 OFFRAMP INTO OLD T INTO ALICE STREET, OFFLOAD ONLY AT YMCA. PROCEED WITH ALICE STREET RN LEFT INTO CRABBLE STREET, TURN LEFT INTO OSBORNE STREET, OFFLOAD AND MAINDER OF THE FORWARD ROUTE IN REVERSE. |
| | FROM DUNDEE GREYTOWN PC ROAD (M31), PP STREET, TURN STAPPLETON F N3 OFFRAMP IN WITH ALICE STI OSBORNE STR ROUTE IN REVE CONDITIONS/R | TAXI RANK FOLLOW THE SAME ROUTE UP TO PO GOCEED TO NEW HANOVER, AND PROCEED TO PII PAD TO ONRAMP TO N3, PROCEED WITH N3, BYPA ROCEED WITH OLD MAIN ROAD (M31), TURN RIGHT RIGHT INTO OLD MAID ROAD (M31), PROCEED WITH ROAD (M5), TURN LEFT INTO J. S. MARWICK HIGHW ITO OLD DUTCH ROAD (M31), PROCEED WITH OLD REET (M4) TURN LEFT INTO ALBERT STREET, THEI EET TO OSBORNE TAXI RANK, OFFLOAD AND LOAI ERSE. | MEROY, PROCEED TO TUGELA FERRY, PROCEED TO KEATS DRIFT, PROCEED TO TETERMARITZBURG, ENTERING ALONG NEW GREYTOWN ROAD, PROCEED WITH NEW SS CATO RIDGE, PROCEED ALONG N3- OFF RAMP INTO M13, LEFT INTO OLD MAIN INTO MODDLE STREET PINETOWN, OFFLOAD ONLY. PROCEED WITH MOODLE TH OLD MAIN ROAD M31, TURN RIGHT INTO STAPPLETON ROAD (M5) PROCEED WITH AY (M13), PROCEED WITH J. S. MARWICK HIGHWAY (M13), INTO N3, PROCEED WITH AY (M13), PROCEED WITH J. S. MARWICK HIGHWAY (M13), INTO N3, PROCEED WITH DUTCH ROAD STRAIGHT INTO ALICE STREET, OFFLOAD ONLY AT YMCA. PROCEED NITO UMGENI ROAD, TURN LEFT INTO CRABBLE STREET, TURN LEFT INTO D AND RETURN AS PER RETURN ROUTE AND THE REMAINDER OF THE FORWARD ALLOWED ON THE FORWARD JOURNEY, NO SETTING DOWN OF PASSENGERS IS DURDRAM. |
| | RETURN ROUT | E FROM DURBAN TO DUNDEE FROM OSBOURNE S EET, CANONGATE ROAD, INTO THE WESTERN FRE | TREET TAXI RANK INTO FIRST AVENUE JOIN EPSON ROAD, UMGENI ROAD INTO EWAY (N3) AND PROCEED ALONG N3 AND THE REMAINDER OF THE FORWARD |
| 12.10 | 2207BP2207BP0 | 00050946 - DUNDEE TO SIBONGILE TOWNSHIP | |
| | VICTORIA STRE | | DCEED ALONG SMITH STREET, PROCEED ALONG SMITH STREET, TURN RIGHT INTO D PROCEED ALONG CORNHILL STREET STRAIGHT INTO SIBONGILE. OFFLOAD, LOAD |
| 12.11 | | 00050947 - DUNDEE TO RORKE'S DRIFT (VIA BON D | OU/DE WAAL). |
| | PROCEED ALO | NG VICTORIA STREET (R68), TURN LEFT INTO WILS | DCEED ALONG SMITH STREET, TURN RIGHT INTO VICTORIA STREET (R68), SON STREET (R33), PROCEED ALONG WILSON STREET, FOLLOW R33, TURN LEFT FT, SHIYANE MISSION, OFF LOAD, LOAD AND RETURN ALONG THE FORWARD ROUTE |
| 12.12 | 2207BP2207BP0 | 00050948 - DUNDEE TO WASBANK | |
| | ALONG VICTOR | | D ALONG SMITH STREET, TURN RIGHT INTO VICTORIA STREET (R68), PROCEED 3 P33-2 TO WASBANK, PROCEED ALONG P33-2, TURN LEFT INTO STATION STREET, WARD ROUTE IN REVERSE. |
| 12.13 | | 00050950 - DUNDEE TO VRYHEID | |
| | WITH R68/33 BE RANK, OFFLOA CRESCENT, TU CRESCENT, PR | ECOMING R33, PROCEED WITH R33(P34-3) TO VRYI D ONLY. FROM VRYHEID TAXI RANK TURN LEFT IN RN LEFT INTO RAILWAY STATION TAXI RANK, AND | DEED ALONG SMITH STREET, TURN LEFT INTO VICTORIA STREET (R68), PROCEED HEID TOWN STRAIGHT INTO CHURCH STREET, TURN RIGHT INTO VRYHEID TAXI TO CHURCH STREET, PROCEED ALONG CHURCH STREET STRAIGHT INTO STRETCH OFFLOAD ONLY. FROM RAILWAY STATION TAXI RANK TURN RIGHT INTO STRECH VRYHEID TAXI RANK, LOAD ONLY AND RETURN ALONG CHURCH STREET, INTO R33 TE IN REVERSE |
| 12.14 | | 00050958 - DUNDEE TO DUNDEE HOSPITAL | |
| | VICTORIA STRE | | DCEED ALONG SMITH STREET, PROCEED ALONG SMITH STREET, TURN RIGHT INTO T, PROCEED STRAIGHT INTO DUNDEE HOSPITAL, OFFLOAD, LOAD AND RETURN |
| 12.15 | | 00050960 - DUNDEE TO STRATHMORE PARK | |
| | | TAXI RANK TURN RIGHT INTO SMITH STREET, PROTOCOLOGICAL TRANSPORTED FOR THE TAXE TO STRATHMORE, OFFLOAD, LOAD AND RETURN | DCEED ALONG SMITH STREET, TURN RIGHT INTO VICTORIA STREET (R68), AND ALONG FORWARD ROUTE IN REVERSE. |
| 12.16 | - | 00050962 - DUNDEE TO PEACEVALE/FORESTDALE | |
| | RIGHT INTO HA WITH HAJEE JA COMMERCIAL S | JEE JAMAL STREET, PROCEED ALONG HAJEE JAM MAL STREET INTO FORESTDALE, OFFLOAD, LOAD | DCEED ALONG SMITH STREET, TURN RIGHT INTO VICTORIA STREET (R68), TURN IAL STREET, AND TURN RIGHT INTO PEACEVALE, OFFLOAD AND LOAD. PROCEED . FROM FORESTDALE TURN RIGHT INTO COMMERCIAL STREET, PROCEED ALONG ED ALONG WILSON STREET, TURN RIGHT INTO VICTORIA STREET (R68), PROCEED C. |

| | | transport Department: Transport Province of KwaZulu-Natal | GAZETTE LGKZNG46-2024-FEB REGION: ALL |
|-------|---|--|--|
| 12.17 | 2207BP2207XJ10 | 0050582 - DUNDEE TO EMPANGENI | |
| | PROCEED ALON BABANANGO, FO EMPANGENI (R3 | IG VICTORIA STREET (R68), FOLLOW R68/R3 DLLOW R68 UP TO R34, TURN RIGHT INTO R | T, PROCEED ALONG SMITH STREET, TURN RIGHT INTO VICTORIA STREET (R68), 3, TURN RIGHT INTO R68, FOLLOW R68 TO NOUTHU, PROCEED ALONG R68 TO 34, FOLLOW R34 TO MELMOTH, FOLLOW R34 TO NKWALENI, TURN LEFT TOWARDS TRAIGHT INTO MAIN ROAD, TURN RIGHT INTO WEIGHTMAN STREET TAXI RANK, 'E IN REVERSE. |
| | ALONG VICTORI (R34), INTO R66 FOLLOW R34 TC | A STREET (R68), FOLLOW R68/R33 TO VRYH , AND PROCEED TO ULUNDI TAXI RANK, OF) NKWALENI, TURN LEFT TOWARDS EMPAN | T, PROCEED ALONG SMITH STREET, TURN LEFT INTO VICTORIA STREET (R68), PROCEED EID, TURN RIGHT INTO VRYHEID BYPASS (R34) PROCEED ALONG R34 TOWARDS ULUNDI "LOAD ONLY, FROM ULUNDI TAXI RANK RETURN TO R34, FOLLOW R34 TO MELMOTH, BENI (R34), PROCEED ALONG R34 TO EMPANGENI STRAIGHT INTO MAIN ROAD, TURN AD AND RETURN ALONG THE FORWARD ROUTE IN REVERSE. |
| 12.18 | FROM DUNDEE | ET, LEFT INTO WILSON STREET (R33), PROC | EED ALONG SMITH STREET, TURN RIGHT INTO VICTORIA STREET (R68), PROCEED ALONG EED ALONG WILSON STREET, FOLLOW R33 TO HELPMEKAAR, FOLLOW R33 TO POMEROY A FERRY TAXI RANK AND RETURN ALONG ROUTE IN REVERSE. |
| 12.19 | FROM DUNDEE | 33 - DUNDEE TO STRATHFORD FARM TAXI RANK TURN RIGHT INTO SMITH STREE ARM AND RETURN WITH PASSENGERS USII | T, FROM SMITH STREET TURN LEFT INTO COMMERCIAL STREET FOLLOW R33 TO IG THE SAME ROUTE. |

| Ż | | transport Department: | | | GAZETTE LGKZNG46-2024-FEB |
|----|--|---|--|---|--|
| 4 | | Transport Province of KwaZulu-Natal | | | REGION: ALL |
| | Application Num | ber: APP0170361 | 2) | Gazette Number | r: LGKZNG46-2024-FEB |
| | Applicant: JV GU ID NO. 59051006 Association: NTU | | 4) | Applicant Addre 3 ELLANDS ROA WESTRIDGE DURBAN 4319 | |
| | Existing Licence ID NO. NOT APPL | Holder: NOT APPLICABLE ICABLE | 6) | | e Holder Address: LE |
| | Type of application | on: NEW OPERATING LICENCE | 8) | Operating Licen | ce Number: LGKZN1403000511 |
| | Vehicle Type: MI | | 10) | 1 X 15 (SEATED |) + 0 (STANDING) |
|) | Region: GREATE | R NORTH 049298 - NTUZUMA TO PHOENIX (UMHLANGA | | | |
| | 4 WITHIN NTUZUI HIGHWAY RIGHT DRIVE RIGHT INT ROAD AND PROC INTO THE M41 AN | TING POINT (ITHENDELE DRIVE TAXI RANK)N WA TOWNSHIP ALONG ITHENDELE DRIVE LEI INTO INTO M41 LEFT INTO UMHLANGA ROCH O LIGHT HOUSE ROAD LEFT INTO AN ON RA EED TO THE RANK (S) AS PER ANY OF THE F ID PROCEED AS PER THE ABOVE ROUTE. 049300 - KWAMASHU TO NTUZUMA | FT INTO NTUZUMA AC (S DRIVE INTO LIGHTI MP TO THE M4 RIGHT | CESS ROAD INTO IN HOUSE ROAD LEFT II INTO ARGYLE ROAD | DUSTRIAL PARK ROAD LEFT INTO PHOENIX NTO TANAGER WAY RIGHT INTO LAGOON) LEFT INTO UMGENI ROAD LEFT INTO UMG |
| .2 | FROM KWAMASH TO THE INNER CI 6.1.1 ALTERNATIV FROM KWAMASH INGCEBO DRIVE, TO THE INNER CI | U MAIN TAXI RANK ON MALANDELA ROAD, IN RCLE ROUTES WITHIN NTUZUMA AND TO TH | IE RANK ON ITHENDE NTO BHEJANE ROAD, BHALANE, RIGHT INTO | LE DRIVE NEAR BHE LEFT INTO NYALA RO D IHOBHE AVENUE, L | KUZULU DRIVE. DAD, INTO UNDIYAZANA GROVE, INTO LEFT INTO ITHENDELE DRIVE AND PROCEEI |
| .3 | FROM BESTER'S ROUTE(S) 1 TO 4 6.3. KWAMASHU FROM KWAMASH ROAD, RIGHT INT NEAR BHEKUZUL | ATHAWN TO MUSUMA TAXI RANK, LEFT INTO NTUZUMA ACCESS R ABOVE, AND TO THE END POINT ON ITHEND CROSSROADS TO NTUZUMA U CROSSROADS TAXI RANK, LEFT INTO MAL O ITHENDELE DRIVE AND PROCEED TO ANY U DRIVE TAXI RANK. 049295 - NTUZUMA TO DURBAN | ELE DRIVE AND BHE | KUZULU DRIVE TAXI I INTO KWAMASHU HI | RANK. IGHWAY (M25), LEFT INTO NTUZUMA ACCES |
| .5 | FROM ITHENDEL RIGHT INTO KWA RANK OR RIGHT | E DRIVE TAXI RANK NEAR KWANOZAZA SHO MASHU HIGHWAY (M25) INTO NORTH COAST INTO LEOPOLD STREET RIGHT INTO WARWIG E DRIVE TAXI RANK NEAR KWANOZAZA SHO | ROAD INTO UMGENI CK AVENUE INTO CEN | ROAD (PROCEED TO ITENARY ROAD AND | D SOLDIER'S WAY AND TO SOLDIER'S WAY PROCEED TO CENTENARY ROAD TAXI RAN |
| | ROUTES 1 TO 4 A NORTH COAST R | BOVE INTO KWAMASHU HIGHWAY(M25) RIGI OAD AND PROCEED TO THE END POINTS AS | HT INTO THE N2 LEFT IN 1.1 ABOVE. | INTO INANDA ROAD |) (M21) INTO SEA COW LAKE ROAD RIGHT IN |
| | UMGENI ROAD (N | NG POINT IN 1.1 ABOVE INTO KWAMASHU HI 119) ALONG UMGENI ROAD AND PROCEED TI TING POINT IN 1.1 ABOVE INTO KWAMASHU I | O THE END POINTS A | S IN 1.1 | |
| | OLD DUTCH ROA WAY AND PROCE | D (LEFT INTO CENTENARY ROAD AND PROC ED TO SOLDIER'S WAY TAXI RANK. | EED TO CENTENARY | ROAD TAXI RANK OF | R INTO ALICE STREET RIGHT INTO SOLDIER |
| .4 | ROAD RIGHT INTO INTO SOLDIER'S STREET RIGHT IN | TING POINT IN 1.1 ABOVE INTO KWAMASHU I D BRICKHILL ROAD INTO POINT ROAD RIGHT WAY RIGHT INTO QUEEN STREET RIGHT INT ITO WARWICK AVENUE INTO CENTENARY R 049296 - NTUZUMA TO PINETOWN | INTO BAY TERRACE O FIELD STREET AND | RIGHT INTO STANGE PROCEED TO SOLD | ER STREET LEFT INTO ORDNANCE ROAD LE IER'S WAY TAXI RANK OR INTO LEOPOLD |
| | WITHIN NTUZUM | TING POINT ON ITHENDELE DRIVE NEAR KW. A TOWNSHIP ALONG ITHENDELE DRIVE LEFT ING THE N2 LEFT INTO INANDA ROAD (M21) (INTO MOODIE STREET RIGHT INTO HILL ST | INTO NTUZUMA ACC | EDD ROAD RIGHT IN D UMGENI ROAD (M1 | TO KWAMASHU HIGHWAY (M25) TURN RIGH 9) INTO ST JOHNS AVENUE RIGHT INTO OLI |
| | FROM THE STAR | TING POINT ABOVE ALONG THE ROUTES IND IOAD RIGHT INTO MOODIE STREET RIGHT IN | | | |
| | VOLEK ROAD LEF ESCOM ROAD RIG LEFT INTO MALC | TING POINT ABOVE ALONG THE ROUTES IND FT INTO SHEPSTONE ROAD LEFT INTO REGE GHT INTO OLD MAIN ROAD RIGHT INTO TRAF OLM ROAD LEFT INTO ALBERT ROAD LEFT IN T AND PROCEED TO THE TAXI RANK ON HILI | INT STREET RIGHT IN FORD ROAD LEFT IN NTO ALEXANDER ROA | TO CHELSEA AVENU TO HILLCLIMB ROAD | E LEFT INTO CHELSEA AVENUE LEFT INTO LEFT INTO KYALAMI ROAD INTO CIRCUIT R |
| 5 | 2206MY2206U200 | 049297 - NTUZUMA TO VERULAM | | | |
| | WITHIN NTUZUM M25 LEFT INTO R | TING POINT (ITHENDELE DRIVE TAXI RANK) N A TOWNSHIP ALONG ITHENDELE DRIVE LEFT 102 PASS WHITE HOUSE SHOPPING CENTRE AXI RANK ON IRELAND STREET. | INTO NTUZUMA ACC | ESS ROAD RIGHT IN | TO KWAMASHU HIGHWAY (M25) ALONG THE |
| | ALTERNATIVE RO ALONG THE SAM | DUTE | | | |



transport Department: Transport

GAZETTE

LGKZNG46-2024-FEB

REGION: ALL

12.6 21004R2206MY00049299 - DURBAN TO NTUZUMA

FROM SOLDIER'S WAY TAXI RANK RIGHT INTO FIELD STREET INTO ALBERT STREET INTO UMGENI ROAD INTO NORTH COAST ROAD INTO KWAMASHU HIGHWAY (M25) LEFT INTO NTUZUMA ACCESS ROAD ALONG NTUZUMA ACCESS ROAD RIGHT INTO ITHENDELE DRIVE AND PROCEED TO NTUZUMA ALONG ANY OF THE INNER CIRLE ROUTES WITHIN NTUZUMA.

FROM CENTENARY ROAD TAXI RANK RIGHT INTO MARKET ROAD LEFT INTO ALICE STREET LEFT INTO ALBERT STREET INTO UMGENI ROAD INTO NORTH COAST ROAD INTO KWAMASHU HIGHWAY (M25) AND PROCEED TO THE END POINT ALONG ROUTES IN 5.1 ABOVE.

FROM SOLDIER'S WAY TAXI RANK RIGHT INTO FIELD STREET LEFT INTO LEOPOLD STREET INTO CANONGATE ROAD OR FROM CENTENARY ROAD TAXI RANK RIGHT INTO MARKET ROAD RIGHT INTO LEOPOLD STREET INTO CANONGATE ROAD INTO THE WESTERN FREEWAY (N3) INTO THE N2 LEFT INTO KWAMASHU HIGHWAY (M25) AND PROCEED TO THE END POINT ALONG ROUTES IN 5.1 ABOVE.

| 2 | | transport Department: Transport Province of KwaZulu-Natal | | GAZETTE LGKZNG46-2024-FEB REGION: ALL |
|------|--|---|--|--|
| 1) | Application Num | ber: APP0170315 | 2) | Gazette Number: LGKZNG46-2024-FEB |
| 3) | Applicant: W ZA ID NO. 86091657 Association: UN | | 4) | Applicant Address: S 261 RD 7 UMLAZI 4066 |
| 5) | Existing Licence ID NO. 76031154 | e Holder: WA NGWANE 26086 | 6) | Existing Licence Holder Address: B832 P.O ROAD 222 UMLAZI B UMLAZI 4031 |
| 7) | Type of applicat | ion: NORMAL TRANSFER | 8) | Operating Licence Number: LGKZN1203000552 |
| 9) | Vehicle Type: M | INIBUS | 10) | 1 X 15 (SEATED) + 0 (STANDING) |
| 11) | Region: NINGIZI | MU 2 | | |
| 12.1 | FROM EMAWELE HIMALAYAS ROJ INTO POINT ROJ THE RANK IN RU FROM EMAWELY AND RETURN, TI EZIMBUZINI TAX DURBAN TO UM ROAD, INTO CHI SOLOMON MATO UM ROAD, INTO CHI SOLOMON MATO RIGHT INTO SOL | DOFF RAMP, RIGHT INTO HIMALAYAS ROAD, LEFT IN' D, RIGHT INTO BAY TERRACE, RIGHT INTO SHEPSTO' SSELL STREET WENI TAXI RANK ALONG ANY OF THE ROUTES INTO AN URNING RIGHT INTO MANGOSUTHU HIGHWAY, LEFT IN I RANK AND RETURN TO EMAWELWENI TAXI RANK AL LAZI (A,B,C & W) "FROM THE TAXI RANK ON RUSSELL EF ALBERT LUTHULI FREEWAY (M4), INTO MANGOSUT ANGU ROAD, AND PROCEED ALONG ANY OF ROUTES I TAXI RANK, RIGHT INTO PRINCE MCWAYZENI ROAD OMON MAHLANGU ROAD, LEFT INTO VENIYENI ROAD | TO CHIEF ALE NE ROAD, LEF ND ALONG MA NTO SIBUSISC DNG THE SAN STREET, ALO HU HIGHWAY IN REVERSE D, INTO SIBUS | NG RUSSELL STREET, LEFT INTO LEOPOLD STREET, INTO MARKET (M30) OFF RAMP, INTO MANGOSUTHU HIGHWAY, RIGHT INTO |
| 12.2 | FROM EMAWELE | 0049307 - UMLAZI TO MANGOSUTHU HIGHWAY ENI TAXI RANK (ON ROAD 2003), ALONG ROAD 2003, RII NTO VENIYENI, RIGHT INTO SOLOMON MAHLANGU, LEI | | ESSING MABASO ROAD, RIGHT INTO ROAD 336, RIGHT INTO ROAD GOSUTHU HIGHWAY. |
| 12.3 | FROM EMAWEL | 049308 - EMAWELENI TO MANGOSUTHU HIGHWAY NENI TAXI RANK (ON ROAD 2003) ALONG ROAD 2003, L ANGU, LEFT INTO MANGOSUTHU HIGHWAY. | EFT INTO VE | NIYENI ROAD, RIGHT INTO ROAD NO.403 AND RETURN, RIGHT INTO |
| 12.4 | FROM THE TAXI LUTHULI FREEW AND PROCEED A EZINMBUZINI TC FROM EZIMBUZI | (AY (M4), INTO MANGOSUTHU HIGHWAY (M30) OFF RAN ALONG ANY OF ROUTES (1) OR (2) IN REVERSE TO THE 9 UMLAZI (A, B, C & W) NI TAXI RANK, RIGHT INTO PRINCE MCWAYIZENI ROAL | MP, INTO MAN E STARTING F D, INTO SIBUS | LEOPOLD STREET, INTO MARKET ROAD, INTO CHIEF ALBERT IGOSUTHU HIGHWAY, RIGHT INTO SOLOMON MAHLANGU ROAD, YOINT. SISO MADAKANE ROAD, LEFT INTO MANGOSUTHU HIGHWAY, ED ALONG ROUTES (1) OR (2) TO THE STARTING POINT. |

and the second

| | | transport Department: Transport Province of KwaZulu-Natal | | GAZETTE LGKZNG46-2024-FEB REGION: ALL | |
|-----------|---|--|-------------------|--|--|
| 1) 3) | Applicant: JS ZU ID NO. 67052954 | | 2) 4) | Gazette Number: LGKZNG46-2024-FEB Applicant Address: P O BOX 457 RICHMOND | |
| 5) | Existing Licence ID NO. NOT APP | Holder: NOT APPLICABLE LICABLE | 6) | 3780 Existing Licence Holder Address: NOT APPLICABLE | |
| 7) | | ion: NEW OPERATING LICENCE | 8) | Operating Licence Number: NOTAVAILABLE | |
| 9) 11) | Vehicle Type: M Region: UMGUN | | 10) | 1 X 15 (SEATED) + 0 (STANDING) | |
| 12.1 | INBOUND: FROM RICHMON ALTERNATIVE R | 951082 - RICHMOND TO DURBAN D RANK NO. 2, NELSON STREET (KPX0023),CHILLE DUTE: NELSON STREET, CHILLEY STREET, SHEPT HMOND OUTBOUND: FROM DURBAN, N3, P338 ,MR | SONE STREET, M | R5, P338, M13,OLD MIAN ROAD, CROMPTON ROAD, M13, N3. | |
| 12.2 | RESTRICTIONS: ONLY DROPPING-OFF OF PASSENGERS IS PERMITTED IN PINETOWN, PICKING-UP OF PASSENGERS IS NOT PERMITTED. 2 2206A021008Q10144132 - RICHMOND TO IXOPO. FROM RICHMOND RANK NO2-NELSON (KPX0023) ROUTEVIA NELSON, CHILLEY, SHEPSTONE, MR5 TO IXOPO. OUTBOUND:FROM IXOPO ROUTE VIA MR5, SHEPSTONE, CHILLEY, NELSON TO RICHMOND RANK NO.NELSON (KPX0023). | | | | |
| 12.3 | 2206A02100H310051081 - RICHMOND TO PIETERMARITZBURG FROM RICHMOND RANK NO.2 NELSON STREET(KPX0023), CHILLEY STREET, DURBAN ROAD, MR5, REGGIE HADEBE(RICHMOND)ROAD, ALEXANDRA ROAD, COLLEGE ROAD, WEST STREET, LANGALIBALELE (LONGMARKET) STREET, CHURCH STREET, BOSHOFF STREET TO PROFESSOR NYEMBEZI (SYMMONS) CENTRE TAX TERMIANL (KPC0093) .FROM:PROFESSOR NYEMBEZI (SYMMONS)CENTRE TAXI TERMINAL(KPC0093),PIETERMARITZ, CHIEF ALBERT LUTHULI (COMMERCIAL) STREET, ALEXANDRA ROAD, REGGIE HADEBE (RICHMOND) ROAD, MR5, DURBAN ROAD, CHILLEY STREET, NELSON STREET TO RICHMOND RANK NO.2 ? NELSON (KPX0023). | | | | |
| 12.4 | 2206A02206A00206A000051079 - RICHMOND TO ESTON INBOUND: FROM RICHMOND RAK NO.2 - NELSON STREET (KPX0023)ROUTE:PASSING NELSON STREET, CHILLEY STREET, SHEPSTONE STREET, MR5, P24,P21 TO ESTON RANK OFF P489 (KPX0022). OUTBOUND:FROM ESTON RANK, OFF P489 (KPX0022)ROUTE - PASSING: P21, P24, MR5, SHEPSTONE STREET, CHILLEY STREET, NELSON STREET TO | | | | |
| 12.5 | RICHMOND RANK NO. 2 NELSON STREET (KPX0023). 2206A02206A000051080 - MASANGAZANE TO RICHMOND. INBOUND: FROM MASANGAZANE – P121/D388 (KPX0025) ROUTE PASSING, P121, SHEPSTONE TO RICHMOND RANK NO.1-OFF SHEPSTONE STREET (KPX0023). OUTBOUND: FROM RICHMOND RANK NO.1-OFF SHEPSTONE STREET (KPX0023) ROUTE PASSING SHEPSTONE, P121 TO MASANGAZANE – P121/D388 | | | | |
| 12.6 | (KPX0025). 2206A02206A000051083 - GENGESHE TO RICHMOND. INBOUND FROM: GENGESHE ROUTE - PASSING: D684, P121, MR5, SHEPSTONE STREET TO RICHMOND RANK NO.1 SHEPSTONE STREET (KPX0024). OUTBOUND | | | | |
| 12.7 | 2206A02206A000 | 051084 - MAGODA TO RICHMOND. | | HEPSTONE STREET, MR5, P121, D684 TO GENGESHE. | |
| 12.8 | 2206A02206A000 INBOUND FROM OUTBOUND | 051085 - NDALENI TO RICHMOND NDALENI ROUTE - PASSING: D1229, SHEPSTONE | STREET TO RICH | PASSING: SHEPSTONE STREET, D1229, D1231 TO MAGODA. | |
| 12.9 | TO NDALENI. | ID RANK NO. 1-SHEPSTONE STREET (KPX0024) RC | DUTE - PASSING: S | SHEPSIONE STREET, D1229 | |
| | INBOUND FROM STREET. | PHATHENI TO RICHMOND RANK NO.2-NELSON ST | | D59, MR5, SHEPSTONE STREET, CHILLEY STREET, NELSON | |
| | OUTBOUND FRO PHATHENI. | UM HIGHMOND HANK NO. 2-NELSON STREET (KPXI | 0023),NELSON ST | REET, CHILLEY STREET, SHEPSTONE STREET, MR5,D59 TO | |

GAZETTE

REGION: ALL

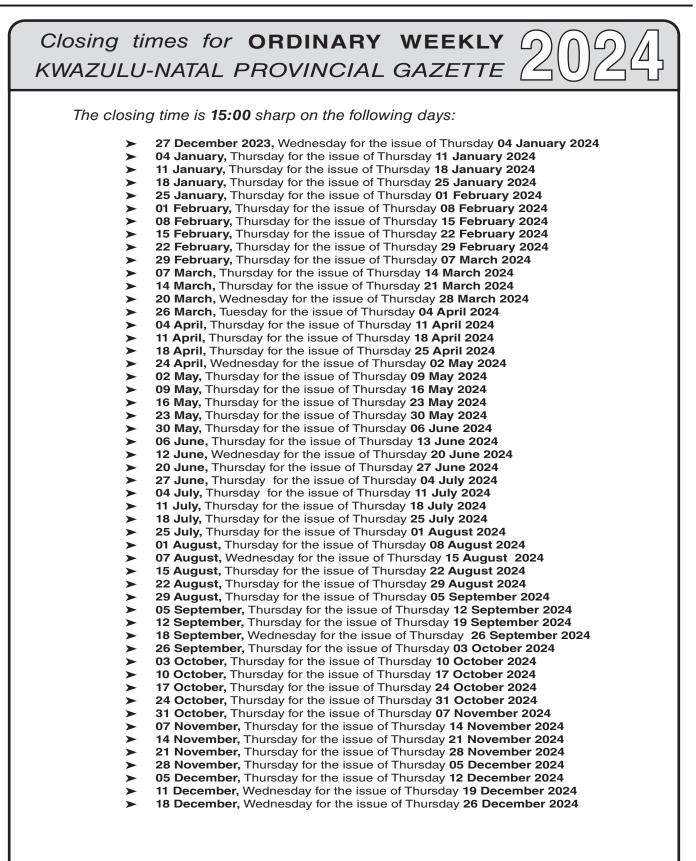
LGKZNG46-2024-FEB



OUTBOUND: FROM RICHMOND RANK NO.1-SHEPSTONE STREET (KPX0024) ROUTE - PASSING: SHEPSTONE STREET, D1229, D1231, D1230 TO SIMOZOMENI. 12.11 2206A02206A000051088 - NHLAZUKA TO RICHMOND FROM NHLAZUKA, D274,MR5, SHEPSTONE STREET, CHILLEY STREET, NELSON STREET TO RICHMOND RANK NO.2-NELSON STREET (KPX0023) FROM: RICHMOND RANK NO.2-NELSON STREET (KPX0023), CHILLEY STREET, SHEPSTONE STREET, MR5, D274 TO NHLAZUKA.

| | | transport Department: Transport Province of KwaZulu-Natal | | GAZETTE LGKZNG46-2024-FEB REGION: ALL | |
|------|---|--|-----|--|--|
| 1) | Application Nur | nber: APP0170482 | 2) | Gazette Number: LGKZNG46-2024-FEB | |
| 3) | Applicant: M JUGDEV ID NO. 7109115206080 Association: DURBAN-VERULAM TAXI ASSOCIATION | | 4) | Applicant Address: 4 ANNOOR CREST RIYADH 4339 | |
| 5) | Existing Licence Holder: J KUNJBEHARIE ID NO. 4310045107082 | | 6) | Existing Licence Holder Address: 92 P.O. BOX VERULAM 4340 | |
| 7) | Type of application: NORMAL TRANSFER | | 8) | Operating Licence Number: LGKZN1403002394 | |
| 9) | Vehicle Type: MINIBUS | | 10) | 1 X 15 (SEATED) + 0 (STANDING) | |
| 11) | Region: GREATER NORTH | | | | |
| | FROM TAXI RANK 55 IN BROOK STREET, RIGHT INTO RUSSELL STREET, RIGHT INTO ALICE STREET BECOMING OLD FORT ROAD, LEFT INTO STANGER STREET BECOMING M4, LEFT ON M43 / WATSON HIGHWAY, LEFT INTO R102, RIGHT INTO MARKET LANE INTO TONGAAT TAXI RANK AND RETURN TO R102 AND PROCEED TO STANGER OR VERULAM TAXI RANK AND RETURN TO DURBAN. | | | | |
| 12.2 | 21004R22027Q10049654 - DURBAN TO STANGER FROM RANKS 55 IN BROOK STREET, RIGHT INTO RUSSELL STREET, RIGHT INTO ALICE STREET BECOMING OLD FORT ROAD, LEFT INTO STANGER STREET BECOMING NORTHERN FREEWAY M4 PROCEEDING TO LEO BOYD HIGHWAY, BECOMING P398, LEFT P445, RIGHT N2, R74, LEFT INTO KING GEORGE ROAD, LEFT INTO BALCOM STREET INTO STANGER TAXI RANK, AND RETURN ALONG THE SAME ROUTE IN REVERSE. FROM RANK 55 IN BROOK STREET, RIGHT INTO RUSSELL STREET, LEFT INTO LEOPOLD STREET BECOMING CANONGATE ROAD, RIGHT TO JOIN N3 TO SPAGHETTI JUNCTION, TAKE N2 NORTH, LEFT ON R74 PROCEED SAME AS IN 1A TO BALCOM STREET TAXI RANK, STANGER AND RETURN. FROM TAXI RANK IN BALCOM STREET (STANGER) RIGHT INTO R74, ON RAMP N2 SOUTH, LEFT N3, LEFT OLD DUTCH ROAD, BECOMING ALICE STREET, RIGHT INTO GREY STREET, RIGHT INTO PRINCE EDWARD STREET, LEFT INTO BROOK STREET TAXI RANK 55. | | | | |
| 12.3 | - | 21004R2206U200049656 - DURBAN TO VERULAM | | | |
| 12.3 | FROM RANK 62 IN PRINCE EDWARD STREET, ALONG PRINCE EDWARD STREET, LEFT INTO FIELD STREET, RIGHT INTO OLD FORT ROAD, LEF M4, LEFT OFF RAMP ON M41 PROCEED TO R102, RIGHT INTO WICK STREET, LEFT INTO IRELAND STREET TAXI RANK AND RETURN ALONG TH ROUTE AS PER C BELOW. ALTERNATIVE SAME ROUTE AS SET OUT IN 3A, ALONG M4, LEFT ON M27 / UMDLOTI LINK ROAD, PROCEED TO IRELAND STREET TAXI RANK AND RETURN AI THE SAME ROUTE IN REVERSE. | | | | |
| | FROM TAXI RANK IN IRELAND STREET, ALONG IRELAND STREET, RIGHT INTO WICK STREET, LEFT INTO R102 BECOMING M41, RIGHT INTO N STANGER STREET, PRINCE ALFRED STREET RIGHT INTO ORDNANCE ROAD, BECOMING LEOPOLD STREET, LEFT INTO GREY STREET, RIGH PRINCE EDWARD STREET INTO TAXI RANK 62. | | | | |

This gazette is also available free online at www.gpwonline.co.za



Printed by and obtainable from the Government Printer, Bosman Street, Private Bag X85, Pretoria, 0001. Contact Centre Tel: 012-748 6200. eMail: info.egazette@gpw.gov.za Publications: Tel: (012) 748 6053, 748 6061, 748 6065