

KwaZulu-Natal Province KwaZulu-Natal Provinsie

ISIFUNDAZWE SAKWAZULU-NATALI

Provincial Gazette • Provinsiale Koerant • Igazethi Yesifundazwe


(Registered at the post office as a newspaper) • (As 'n nuusblad by die poskantoor geregistreer) (Irejistiwee njengephephandaba eposihhovisi)

Vol: 18

PIETERMARITZBURG 28 MARCH 2024 28 MAART 2024

No: 2670

Part 1 of 2



IMPORTANT NOTICE:

THE GOVERNMENT PRINTING WORKS WILL NOT BE HELD RESPONSIBLE FOR ANY ERRORS THAT MIGHT OCCUR DUE TO THE SUBMISSION OF INCOMPLETE / INCORRECT / ILLEGIBLE COPY.

No future queries will be handled in connection with the above.

Contents

		azette	Page
No.		No.	No.
	ADVERTISEMENT • ADVERTENSIE		
4	Ugu District Municipality: Standing Rules and Orders of the Council and its committees-Virtual Meetings (Interim COVID-19) and Standing Rules and Orders of UGU Council and Committees of UGU Council	2670	3
	MUNICIPAL NOTICES • MUNISIPALE KENNISGEWINGS		
395 396	Local Government: Municipal Property Rates Amendments Act, 2014 (Act No. 29 of 2014): Public notice calling for inspection of the General Valuation Roll and lodging of objections Local Government Municipal Property Rates Act (6/2004): Richmond Municipality: Public notice calling for		35
	inspection of Supplementary Valuation Roll and Lodging of any objections	2670	37
	PROVINCIAL NOTICES • PROVINSIALE KENNISGEWINGS		
676	Local Government Municipal Property Rates Act No.6 of 2004: Public notice calling for an Inspection of the		
677	Annual Supplementary Valuation Roll No. 1 and lodging of objections Local Government: Municipal Property Rates Act (6/2004) ("MPRA"): Alfred Duma Local Municipality:	2670	38
0	Property Rates By-Law, 2023/2024	2670	39
678	Division of Revenue Act, 2024: Transfer of Funds to Municipalities	2670	48
679	Road Carrier Permits: KwaZulu-Natal		49

Advertisement • Advertensie

ADVERTISEMENT NOTICE 4 OF 2024

UGU DISTRICT MUNICIPALITY			
Policy Custodian	Corporate Services		
Policy Name	STANDING RULES AND ORDERS OF THE COUNCIL AND ITS COMMITTEES- VIRTUAL MEETINGS (INTERIM: COVID-19)		
Policy Number	3/2/3 P		
Status	REVIEW		
Date	2021/2022 FY		
Approved by	COUNCIL		
Date First Approved	25 FEBRUARY 2021		
Date Last Approved	25 AUGUST 2022		
Date for Next Review	2022/23 FY		



Ugu District Municipality - Distrik Munisipaliteit - Umasipala Wesifunda

Pages 1 of 15

Contents

PREAM	BLE	3
1.	INTRODUCTION	3
2.	DEFINITIONS	3
3.	POLICY OBJECTIVES	
3.1	Application and Interpretation of these Rules	
3.2	Notice of Council or Committee Meetings	
3.3	Service of Notices and Agenda	
3.4	Non-Receipt of Notice	
3.5	Technical Support	
3.6	Admission of the Public	
3.7	Quorum	
3.8	Decisions by Voting	
3.9	Dissenting Votes and Abstention	
3.10		
3.11		
3.12		
3.13		
3.14		
3.15	······································	
3.16		
3.17		
3.18		
4.	PRESCRIPTIVE/LEGAL FRAMEWORK	
5.	POLICY APPLICATION	-
6.	ROLES AND RESPONSIBLITIES	
7.	MONITORING AND EVALUATION	
8.	COMMENCEMENT OF THE POLICY	
9.	AMENDMENT AND/OR ABOLITION	
10.	COMPLIANCE AND ENFORCEMENT	
11.	POLICY REVIEW	
12.	APPEAL PROCESS/ GRIEVANCE PROCEDURE	
13.	Records of Approval	15



PREAMBLE

Be it enacted by the Council of Ugu District Municipality, in terms of Section 156(2) of the Constitution of the Republic of South Africa, 1996, read with Section 11(3)(m) of the Local Government: Municipal Systems Act, 2000 (Act No. 32 of 2000), as follows:-

1. INTRODUCTION

The purpose of these Rules is to enable the Council of Ugu District Municipality and its Committees to hold virtual meetings and sittings using technological platforms in terms of applicable legislation, as the current Rules do not make provision for virtual council or committee meetings, voting mechanism applicable to such matters as the provision for public access to such meetings and other ancillary matters.

2. DEFINITIONS

"calendar day" means a twenty-four-hour day as denoted on the calendar;

"chairperson" means a councillor elected in a permanent or acting capacity to control and conduct any meeting of Council or a committee of council;

"Constitution" means the Constitution of the Republic of South Africa, 1996;

"Council" means –

- (a) the Municipality, exercising its legislative and executive authority through its Council of Ugu District Municipality;
- (b) its successor-in-title;
- (c) a structure or person exercising a delegated power or carrying out an instruction, where any power in these Rules and Orders has been delegated or sub-delegated, or an instruction given, as contemplated in section 59 of the Systems Act; and

"contact details" means a physical address, postal address, electronic mail address, telephone number, facsimile number, cellular phone number and any other links in terms of any form of technology.

"councillor" means a member of the Council of Ugu District Municipality.

"day" means any ordinary day other than a Saturday, Sunday, or Public Holiday, except where otherwise stated.



"in-committee" means any virtual council or committee meeting at which the public and/or identified officials of the municipality are excluded;

"integrated development plan" means a single, inclusive, and strategic plan for the development of the municipality and applicable in terms of Chapter 5 of the Systems Act;

"municipal manager" means the person appointed as municipal manager in terms of applicable legislation and includes any person acting in that capacity;

"public" includes the media and means any person residing within the Republic of South Africa;

"Rules" means these Rules and Orders;

"speaker" means the chairperson of the Council erected in terms of section 36 of the Structures Act and includes any acting speaker when he or she is elected to perform the functions of the Speaker;

"table" means to submit a report or any official document to the Council or a Committee of council for consideration at a virtual meeting of the Council or Committee of Council of which notice has been given in terms of these Rules;

"Virtual meetings or sittings" means meetings or sittings of Council or its Committees conducted by any form of technology

"*mutatis mutandis*" means with the necessary changes having been made or with consideration of the respective differences.

3. POLICY OBJECTIVES

3.1 Application and Interpretation of these Rules

- 3.1.1 These Rules govern all virtual meetings of the Council of Ugu District Municipality and any committee of the Council of Ugu District Municipality as well as any other virtual meeting organised under the auspices of the Council of Ugu District Municipality .
- 3.1.2 These Rules, during virtual meetings convened by Council of Ugu District Municipality bind—
 - (a) all councillors;
 - (b) any member of the public while participating in such meeting;
 - (c) any deputation addressing the council or a committee of the council;
 - (d) any official of the municipality;
 - (e) Traditional Leaders participating in Council and its committees in terms of Section 81 of the Municipal Structures Act.



Ugu District Municipality - Distrik Munisipaliteit - Umasipala Wesifunda

- 3.1.3 The Rules and Orders adopted by the Council of Ugu District Municipality shall continue to apply *mutatis mutandis*, to all proceedings of Council and its committees, subject to modifications as outlined in these Rules.
- 3.1.4 Any interpretation of these Rules must be made having due regard to the supremacy of the Constitution, national, provincial and municipal legislation, the rule of law and the rules of natural justice.
- 3.1.5 The ruling of the Speaker or Chairperson with regard to the interpretation of these Rules at a virtual meeting of the Council of Ugu District Municipality or a Committee of such Council will be final and binding, subject to further applicable Rules and legislation.
- 3.1.6 The interpretation and the ruling of the Speaker or Chairperson on any of these Rules must be recorded in the minutes of the virtual council or committee meeting.
- 3.1.7 The Municipal Manager of Ugu District Municipality must keep a register of the rulings and legal opinions.
- 3.1.8 Where there is a conflict between these Rules and the Rules and Orders adopted by the Council of Ugu District Municipality, these Rules shall prevail in all virtual meetings.
- 3.1.9 These Rules shall remain in force for the period of the National State of Disaster and may be extended beyond this period by the Council of Ugu District Municipality for application to all virtual meetings.

3.2 Notice of Council or Committee Meetings

- 3.2.1 The Council must hold an ordinary meeting of the Council not less than once in every three months, subject to applicable legislation.
- 3.2.2 The Chairperson of Council or a Committee of Council must convene all virtual meetings of the Council or Committee in accordance with the procedure prescribed in the Rules and Orders of the Council adopted on 01 September 2016 subject to the following rules:-
 - (a) It shall be the responsibility of the Chairperson of the virtual meeting to issue a duly signed notice, containing the agenda and its annexures of the proposed virtual meeting;
 - (b) The particulars of the virtual meeting must include the date, time and form (tele-conference or video-conferencing) of meeting;
 - (c) All documents of the virtual meeting shall be distributed by any form of electronic communication to which members have access;
 - (d) The Notice to attend a virtual meeting must be given at least
 - (i) five (5) calendar days prior to an ordinary virtual meeting; and
 - (ii) two (2) calendar days prior to a special virtual meeting.



Ugu District Municipality - Distrik Munisipaliteit - Umasipala Wesifunda

- (e) The Speaker may call a special virtual meeting of the council for the purpose of pertinent or urgent council business or at the request of a majority of the councillors of the municipality.
- (f) A special virtual meeting must be held no later than four days from the date of receipt of a request.
- (g) A request for the calling of a special virtual meeting, must comply with the requirements prescribed in the Rules and Orders adopted by the Council on 02 December 2021.
- (h) All virtual meetings will be held on the Microsoft Teams Video Conferencing, Application Software

3.3 Service of Notices and Agenda

- 3.3.1 The Notice to attend a virtual meeting or any other official communication from the Council, must be delivered to:
 - (a) an e-mail address;
 - (b) by a short message service (sms); or
 - (c) by a whatsapp message;

Provided that contact details must be submitted by each Councillor to the Municipal Manager, in writing, by electronic means, within two days of adoption of these Rules, where such details have changed.

3.3.2 All virtual meetings will include the Agenda item "Declaration of Interest and Confidentiality" and a footnote to appear on the In-Committee Agenda stating that the meeting is to be attended by Councillors / Officials only, with no audience.

3.4 Non-Receipt of Notice

- 3.4.1 A councillor may request an investigation regarding the non-receipt of a notice to attend a virtual meeting.
- 3.4.2 The findings of the investigation must be tabled at the next council meeting.
- 3.4.3. Non-receipt of a notice to attend a virtual meeting will not affect the validity of any meeting or proceedings of council or any of its committees.



3.5 Technical Support

- 3.5.1 The Municipal Manager or his / her delegate is responsible for providing technical support to the Council of Ugu District Municipality and each Committee of Council.
- 3.5.2 The Municipal Manager must for this purpose designate Technical Support Teams comprising of at least one Secretariat Official and one ICT Official for the Council of Ugu District Municipality and each Committee
- 3.5.3 The Technical Support Teams must perform pre-conference testing at least a day before each meeting.
- 3.5.4 The Technical Support Team must be available at all times during the meetings.
- 3.5.5 During meetings the system should be treated as "live" even when there are no images appearing on the screen(s).
- 3.5.6 The Municipal Manager must ensure that the system has the capacity to and is able to record all meetings.

3.6 Admission of the Public

- 3.6.1 The Council of the Ugu District Municipality and Committees of Council must facilitate public involvement on matters before it by electronic means.
- 3.6.2 The Council or a Committee of the Council may not for any reason whatsoever, exclude the public when considering, voting or noting any of the following matters
 - (a) a draft by-law tabled in the Council;
 - (b) a budget tabled in the Council;
 - (c) the municipality's Integrated Development Plan, or any amendment of the plan, or any amendment of the plan tabled in Council;
 - (d) the municipality's Performance Management System, or any amendment of the system, tabled in Council;
 - (e) the decision to enter into a service delivery agreement;
 - (f) any reports on an award in terms of Supply Chain Management Policy;
 - (g) the disposal or acquisition of municipal capital asset; and
 - (h) any other matter prescribed by legislation.
- 3.6.3 Members of the public are entitled to request a link to join the proceedings of open virtual Council and Committee meetings.
- 3.6.4 Virtual meetings may also be publicized through live streaming on social media, community radio or via video capable screens accessible to the public provided such places allow members of the public to observe social distance, with no more than five people watching the proceedings at any given time.



Ugu District Municipality - Distrik Munisipaliteit - Umasipala Wesifunda

3.6.5 Where the Council of Ugu District Municipality or Committee deems it necessary to hold in-committee proceedings, the Chairperson shall declare the meeting closed to the public and command the Technical Support Team to switch off public access to the proceedings, subject to applicable legislation.

3.7 Quorum

- 3.7.1 Notwithstanding that there may be vacancies, the quorum of a council must be fifty percent plus one of the number of councillors determined in accordance with the municipality's establishment notice, before a vote may be taken on any matter.
- 3.7.2 Subject to a quorum, the failure of any councillor to vote will not invalidate the proceedings of the Council meeting.

3.8 Decisions by Voting

- 3.8.1 A quorum must be present in order for a vote to be taken.
- 3.8.2 All questions concerning the following matters must be determined by a decision taken by the council with a supporting vote of a majority of the number of councillors determined in accordance with the municipality's establishment notice:
 - (a) the passing of by-laws;
 - (b) the approval of budgets;
 - (c) the imposition of rates and other taxes, levies and duties;
 - (d) the raising of loans;
 - (e) the rescission of a council resolution within 6 months of the taking thereof; and
 - (f) any other matter prescribed by legislation.
- 3.8.3 All other questions before the Council must be decided by a majority of the votes cast by the councillors present either electronically or by voice.
- 3.8.4 If on any matter there is an equality of votes, the Speaker or Chairperson may exercise a casting vote in addition to a deliberative vote as a councillor, provided that a Speaker or Chairperson will not exercise a casting vote during the election of any office bearer of Council and when Council considers matters listed in Section 160(2) of the Constitution, namely
 - (a) the passing of by-laws;
 - (b) the approval of budgets;
 - (c) the imposition of rates and other levies and duties;
 - (d) the raising of loans; and



Ugu District Municipality - Distrik Munisipaliteit - Umasipala Wesifunda

Pages 8 of 15

- (e) any other matter prescribed by legislation.
- 3.8.5 For the purposes of voting, the Municipal Manager must maintain a system that is capable of verifying the votes of delegates cast either electronically or by voice.
- 3.8.6 Traditional Leaders participating in Council shall be afforded with an opportunity to address the Council on a matter before a vote is undertaken.
- 3.8.7 Voting shall be in accordance with this Rule unless the law prescribes otherwise, or the Council or Committee by resolution of a majority of the Councillors present, resolve to proceed with a secret vote.
- 3.8.8 Where a vote is undertaken in secret, each Councillor must be contacted directly by the Municipal Manager or his nominee, and each vote must be recorded in writing for record purposes, provided that the breach of confidentiality shall result in disciplinary processes.
- 3.8.9 During the taking of a vote, no councillor may leave the electronic platform used for the virtual meeting.
- 3.8.10 The Municipal Manager or his nominee must confirm the votes cast and record the result, but the Speaker or Chairperson will announce the result.
- 3.8.11 A councillor shall be entitled to verify with the Municipal Manager, his/her secret vote cast.

3.9 Dissenting Votes and Abstention

- 3.9.1 A councillor may request that his dissenting vote be recorded as evidence of how he or she voted on the motion.
- 3.9.2 A member may abstain from voting without leaving the virtual meeting.

3.10 Minutes and Records

- 3.10.1 The proceedings of every council meeting must be accurately and electronically recorded and retained in accordance with the Archives and Record Service of South Africa Act, 43 of 1996.
- 3.10.2 The correctness of the minutes of the Council or Committee meeting must be considered at the next meeting, failing which, at the following meeting
- 3.10.3 The approved minutes of every meeting of a council or committee other than in-committee meetings must be available to the public on request within a reasonable period following the meeting.



Ugu District Municipality - Distrik Munisipaliteit - Umasipala Wesifunda

3.10.4 Where the Municipal Manager is of the opinion that any resolution or proceeding of a Council or Committee meeting may be in contravention of any law or by-law, he or she must advise the Council or Committee accordingly and full details of such opinion must be recorded in the minutes.

3.11 Attendance

- 3.11.1 All councillors must punctually attend and remain in attendance at each virtual meeting of the council or committee of which that councillor is a member except when leave of absence is granted. Applications for leave of absence must be submitted to the Chairperson and the Secretariat by electronic means at the disposal of each member
- 3.11.2 The Speaker must confirm attendance of councillors at the beginning of the virtual meeting and prior to each adjournment.
- 3.11.3 Attendance must be recorded and filed.
- 3.11.4 Any councillor who is entitled to leave of absence in terms of the Rules and no longer requires such leave, is entitled to attend, participate and vote in the virtual meeting from which leave of absence was granted.
- 3.11.5 Leave of absence must be processed in terms of the process outlined in the Rules and Orders that were adopted
- 3.11.6 A councillor will be deemed absent without leave from the virtual meeting concerned where an application for leave of absence is made at the meeting or has not been granted and he or she
 - (a) failed to attend a virtual meeting;
 - (b) arrives late at the virtual meeting, without having registered their absence initially.
- 3.11.7 A councillor will be deemed present should they fail to remain in attendance at a virtual meeting for the entirety of the meeting, due to network or technical device challenges experienced
- 3.11.8 Application for leave of absence for two or more consecutive virtual Council or Committee meetings must be sanctioned by the Council.
- 3.11.9 Non-attendance must be processed in terms of the process outlined in the Rules and Orders adopted.
- 3.11.10 The official attendance register for a virtual meeting will be downloaded from the Microsoft Teams Application Software and will be accepted as the true and correct attendance for the meeting. Where a meeting is virtual, a manual signed attendance register will not be required.
- 3.11.11 Where a member of a meeting is having technical difficulties with mobile connectivity and joining the meeting, an apology should be sent to the Chairperson to note whilst the member attempts to resolve the connection problem.



Ugu District Municipality - Distrik Munisipaliteit - Umasipala Wesifunda

Pages 10 of 15

3.12 Adjourned Meetings

3.12.1 A virtual Council or Committee meeting may, by majority vote, be adjourned based on a good cause, to another day or hour but no later than 14 days after the original meeting.

3.13 Continuation Meetings

- 3.13.1 When a virtual meeting is adjourned, the notice of the continuation meeting must be served in terms of these Rules.
- 3.13.2 No other business will be transacted at a continuation meeting except such as is specified in the Notice of the Meeting, which was adjourned.

3.14 General Conduct

- 3.14.1 The Speaker or Chairperson of a committee must:
 - a) maintain order during meetings.
 - b) ensure compliance with the Code of Conduct for Councillors during meetings.
 - c) ensure that meetings are conducted in accordance with the Council's Rules and Orders.
 - d) ensure that members conduct themselves in a dignified and orderly manner during meetings and are dressed for the dignity of the meeting when attending video conference meetings
 - e) ensure that no person wears political party attire or regalia during video conference council or committee meetings.
 - f) ensure that members of the public attending meetings conduct themselves in an orderly manner and obey any ruling made by the Speaker or Chairperson of the meeting.
 - g) direct that any councillor or member of the public refusing to comply with the ruling of the Speaker or Chairperson leaves the meeting.
 - h) ensure that Council conduct its business in the highest decorum and integrity that the occasion deserves; and
 - i) ensure that all members do not use offensive or objectionable language.
 - j) Members will observe the following protocols when active in virtual meetings;
 - i) Enter the meeting with the video camera turned off
 - ii) Enter the meeting with the microphone muted
 - iii) Raising the hand functionality when wanting to be recognized by the Chairperson
 - iv) Unmute the microphone when speaking after being recognized by the Chairperson



Ugu District Municipality - Distrik Munisipaliteit - Umasipala Wesifunda

Pages 11 of 15

- v) The Chairperson of the Meeting will have the ability and functionality to;
 - Mute the microphone of any member during the period of the meeting
 - Remove any member from the meeting

vi) Talking time for Councillors is two (2) minutes

3.15 Misconduct and Disorderly Conduct of a Councillor or Persons other than Councillors

- 3.15.1 The Speaker may order a councillor to withdraw and apologise for any word, statement, opinion, or gesture made by that councillor. If a councillor or Councillors behave improperly during a virtual meeting of Council or any of its Committees, the Speaker must direct the councillor or Councillors to conduct themselves properly and, if speaking, to stop speaking.
- 3.15.2 In the event of persistent disregard of the directions of the Speaker, the Speaker may direct such councillor or Councillors to retire from the meeting and to remove himself until the item under discussion has been finalized.
- 3.15.3 Where a Councillor refuses to retire from a meeting, the Speaker may direct that the councillor be removed from the virtual platform of the meeting.
- 3.15.4 Any person, other than a councillor, who misconducts himself or herself, behaves unseemly, must, if the Speaker or Chairperson so directs, be removed from the virtual platform of the meeting.

3.16 Breach

- 3.16.1 Any councillor who fails or refuses to obey these Rules and Orders, or any resolution of Council, may be guilty of a breach of the Rules and the Code of Conduct.
- 3.17 Sanction
- 3.17.1 Where it is alleged that a councillor has breached these Rules and Orders, the Council must, in terms of Item 13 and 14 of the Code of Conduct, authorise an investigation into the alleged breach and may impose a sanction in keeping with Schedule 1 of the Local Government: Municipal Systems Act, 2002.



Ugu District Municipality - Distrik Munisipaliteit - Umasipala Wesifunda

Pages 12 of 15

3.18 Suspension of a Rule or Order

- 3.18.1 In instances of urgency or where a council considers that adherence to a Rule would be unreasonable and would prejudice the operation of a meeting of the council, then the council may with the approval of the majority of the number of Councillors of the municipality and for the duration of that meeting, temporarily relax the provisions of a Rule, provided that:-
 - (a) such relaxation must not be in contravention of any national or provincial legislation or any by-law of the municipality.
 - (b) no Rule may be relaxed when the removal of any political office bearer is before the council.
 - (c) the suspension or relaxation of the Rule relates to an item on the agenda for the meeting of the council or committee of the council.
 - (d) the suspension or relaxation will not affect the matters listed in Section 160(2) of the Constitution of the Republic of South Africa, 1996; and the reasons for the suspension of the Rule are recorded in the minutes of the meeting.

4. PRESCRIPTIVE/LEGAL FRAMEWORK

Ugu District Municipality's Rules and Orders of Council have been developed with recognition of the macro and micro prescriptive context – within which it needs to comply, and policy imperatives of national and provincial government; as indicated below, but not limited to:

- The Local Government Municipal Systems Act, Act No 32 of 2000;
- The Local Government Municipal Finance Management Act, Act No 56 of 2003;

5. POLICY APPLICATION

This Policy is applicable to all Councillors and officials, both future and present, of the Ugu District Municipality.

6. ROLES AND RESPONSIBLITIES

Role-Players and their Responsibilities

6.1 All Departmental Heads

Compliance with the Rules and Orders of Council.



Ugu District Municipality - Distrik Munisipaliteit - Umasipala Wesifunda

Pages 13 of 15

6.2 Corporate Services Department

The Secretariat Unit of Corporate Services is responsible for the co-ordination and is the policy custodian and will ensure its review from time to time.

6.3 Councillors

Compliance with the Rules and Orders of Council.

6.4 Meeting Members

Compliance with the Rules and Orders of Council.

7. MONITORING AND EVALUATION

This Policy shall be monitored and evaluated by the General Manager: Corporate Services and regular monitoring reports submitted to the Management Committee Meeting, Sound Governance and Human Resources Portfolio Committee, Executive Committee and Full Council Meetings.

8. COMMENCEMENT OF THE POLICY

This Policy shall come into effect on the date of the adoption by the Ugu District Municipality Council.

9. AMENDMENT AND/OR ABOLITION

This policy may be amended or repealed by the Municipality through a Council Resolution.

10. COMPLIANCE AND ENFORCEMENT

Violation or non-compliance with this policy will give a just cause for disciplinary steps to be taken.

11. POLICY REVIEW

This Policy will be reviewed annually to ensure applicability and relevance.

12. APPEAL PROCESS/ GRIEVANCE PROCEDURE

The policy must also state what will happen if one of the users thereof is not satisfied or there is a violation with the implementation process.



Pages 14 of 15

No. 2670 17

Records of Approval

Meeting	Date	Resolution
Policy Committee	24 May 2022	Recommendation to MANCO
Extended MANCO/MANCO	06 June 2022	Consultation comments
Portfolio Committee on Sound Governance and Human Resources	19 July 2022	Recommended to EXCO
EXCO	03 August 2022	Recommended to Council
Council	25 August 2022	ADOPTED



Pages 15 of 15

By-Law Name	STANDING RULES AND ORDERS OF UGU COUNCIL AND COMMITTEES OF UGU COUNCIL	
Adopted By	COUNCIL	
Date Adopted	02 December 2021	
Date for Next Review	2026	

STANDING RULES AND ORDERS OF UGU COUNCIL AND COMMITTEES OF COUNCIL

PREAMBLE

WHEREAS every Municipal Councillor shall recognise that the prime function of Local Government is at all times to serve the best interests of all of the community, shall be dedicated to the concepts of effective and democratic Local Government, shall promote the dignity and worth of the services rendered by Local Government and maintain a constructive, creative and practical attitude towards Local Government and a deep sense of social responsibility as an elected representative, shall be dedicated to the highest ideals of honour and integrity in all public and personal relationships in order that the community, Municipal Officials may merit the respect and confidence of the elected representatives shall set and achieve community goals and uphold Municipal policies, shall refrain from interference in the administration of the Municipality and from all other partisan political activities which would impair performance as an elected representative, shall make it a duty to continually improve his professional ability and develop competencies required to perform the duties of an elected representative, shall keep the community informed of Municipal affairs, shall encourage communication and foster friendly and courteous service to the community and seek to improve the quality and image of Municipal Councillors, shall handle each challenge without discrimination and with principles of justice and fairness, shall seek no favour and acknowledge that personal gain or profit secured by a Councillor's position is dishonest, shall adhere to the Code of Conduct for Councillors, comply with the standing rules and orders and by-laws of a Municipal Council and at all times respect the rule of law.

CHAPTER 1- DEFINITIONS

1. Definitions

In these rules, any word or expression shall have the meaning assigned thereto in the relevant legislation, unless the context indicates otherwise-

"Absent", in relation to a meeting of the Council, or its Committee, refers to being absent without having obtained leave from the meeting.

"Amend a motion" refers to making minor alterations or modifications to a motion without changing the original meaning or intention of the motion.

"by-law" refers to legislation passed by the Council of a Municipality;

"Chairperson" refers to a Councillor elected in a permanent or acting capacity to control and conduct any meeting of a Committee of Council;

"Council" or "Municipal Council" refers to the Council of the Ugu Municipality established in terms of Section 18 of the Local Government Municipal Structures Act, Act 117 of 1998.

"Council-in-Committee" refers to when Council, may during the course of its deliberations resolve to sit as a Committee in circumstances where matters of a confidential or legal nature are to be debated or in circumstances where, in the opinion of the majority of the members of the Council, the presence of the media or members of the public would prevent free and open discussion on the matter under consideration.

"Code of Conduct" refers to the Code of Conduct for Councillors contained in Schedule 1 to the Systems Act;

"**Contact details**" refers to a physical address, postal address, electronic mail address, telephone number, facsimile number and cellular-phone number;

"Calendar day" refers to a twenty-four hour day as denoted on the calendar;

"Councillor" refers to a member of a Municipal Council;

"Day" refers to any ordinary day other than a Saturday, Sunday or Public Holiday, except where otherwise stated;

"**Deputation**" refers to a person or group of persons who wish to appear personally before the Council or a Committee of the Council in order to address the Council or Committee of the Council;

"Executive Committee" refers to the Council's executive Committee established in terms of section 43 of the Structures Act;

"Explanation" refers to the clarification of some material part of a Councillor's former speech, or Officials former inputs, which may have been misunderstood nor not being clear;

"in-Committee" refers to any Council or Committee meeting at which the public and or Officials of the Municipality are excluded;

"Integrated Development Plan" refers to the 5-year strategic plan developed by the Municipality and reviewed annually in terms of Chapter 5 of The Local Government Municipal Systems Act.

"Matters arising" refers to the aspect of the Agenda whereby any issues/matters from the previous minutes may be updated to members of the meeting, such as any developments on the issue which are deemed important for the members to be aware of.

"**Mayor**" refers to a Councillor elected as the Mayor of the Municipality in terms of section 48 of the Structures Act;

"Meeting" refers to a meeting of the Council or any one of its Committees;

"**Municipal asset**" refers to any movable, immovable, corporeal, incorporeal, tangible and intangible property to which the Municipality holds title;

"**Municipal Manager**" refers to the person appointed Municipal Manager in terms of section 82 of the Structures Act and includes any person duly acting in that capacity;

"Notice of motion" refers to the instrument by which Councillors may bring items on to the agenda of a Council meeting in terms of rule 23;

"**Peace Officer**" refers to any person declared as a Peace Officer in terms of the Criminal Procedure Act No. 51 of 1977;

"**Point of order**" refers to the pointing out of any deviation from or anything contrary to, the conduct and or any other irregularity in the proceedings of a meeting;

"**Precincts**" refer to the Council chamber and all places of meeting, the areas to which the public are allowed access and all other venues where the meetings of the Council or a Committee of the Council are conducted;

"Privilege and Immunity" means that Councillors have freedom of speech at meetings of the Council and its Committees and that they are not liable to civil or criminal proceedings, arrest, imprisonment or damage for anything that they have said in, produced before or submitted to the Council or any of its Committees, or anything revealed as a result of anything that they have said in, produced before or submitted to the Council or any of its Committees.

"Public" includes the media and means any person residing within the Republic of South Africa;

"Service Delivery Agreement" refers to an agreement between a Municipality and an institution or person mentioned in section 76(b) of the Systems Act in terms of which a Municipal service is provided by that institution or person, either for its own account or on behalf of the Municipality;

"Speaker" refers the Chairperson of the Council elected in terms of section 36 of the Structures Act and includes any acting Speaker when he or she is elected to perform the functions of the Speaker; "Structures Act" means the Local Government: Municipal Structures Act, 1998 (Act No. 117 of 1998); "Systems Act" means the Local Government: Municipal Systems Act, 2000 (Act No. 32 of 2000);

"Structures Act" refers to the Local Government: Municipal Structures Act, 1998 (Act 117 of 1998);

"Systems Act" refers to the Local Government: Municipal Systems Act, 2000 (Act 32 of 2000); "Table" means to present a report or any official document to the Council or a Committee of Council

No. 2670 21

for consideration at a meeting of the Council or a Committee of Council of which notice has been given in terms of these rules and orders;

"**Outstanding List**" refers to a list of matters which Council and or its Committees have taken a resolution against and which Council and its Committees deem worthy of elevating to a monitoring tool which is reported against at every meeting.

Gender and number - In every rule, unless the contrary intention appears, words importing the masculine gender include females and words in the singular number include the plural, and words in the plural number include the singular.

CHAPTER 2 - APPLICATION AND INTERPRETATION OF RULES AND ORDERS

2. Application of these rules and orders

- 2.1 These rules and orders govern the proceedings of the Council and Committees of the Council which shall be complied with by:- (a) all Councillors;
 - (b) any member of the public while present in the precincts;
 - (c) any deputation addressing the Council or a Committee of the Council; and (d) any Municipal official of the Municipality.

3. Interpretation of these rules and orders

- 3.1 Any interpretation of these rules and orders shall be made having due regard to the supremacy of the Constitution, National, Provincial and Municipal legislation, the rule of law and the rules of natural justice.
- 3.2 The ruling of the Speaker or Chairperson with regard to the interpretation of these rules and orders at a meeting of the Council or Committee of the Council shall, subject to rules 3(5) and 3(6), be final and binding.
- 3.3 The interpretation and the ruling of the Speaker or Chairperson of any of these rules and orders shall be recorded in the minutes of the Council or Committee meeting.
- 3.4 The Municipal Manager shall keep a register of the rulings and legal opinions.
- 3.5 Any Councillor may request the Municipal Manager, in writing within five days from a ruling made in terms of rule 3(2), to obtain clarity on the interpretation and ruling. The Municipal Manager shall thereafter report to the Council or Committee of the Council.
- 3.6 The Council or Committee of the Council may, after consideration of the report in terms of rule 3(5) confirm, amend or substitute the ruling of the Speaker or Chairperson subject to any rights which any third party may have accrued as a result of the ruling and all decisions affecting the rights of others must be in writing and reasons must be recorded of such decisions.

CHAPTER 3 - FREQUENCY, ADMISSION OF PUBLIC AND NOTICE OF MEETINGS

4. Council meetings

- 4.1 The Council shall hold an ordinary meeting of the Council on a monthly basis.
- 4.2 The Speaker shall convene all meetings of the Council in accordance with rule 4(1) and subject to rule 6.
- 4.3 The Council shall adjourn for approximately two weeks during July and thirty days during December/January annually.

5. Admission of public

- 5.1 All meetings of the Council and those of its Committees shall be open to the public, and the Council or Committee of the Council may not exclude the public from a meeting, other than when the Council or Committee, due to the nature of the business being transacted or when the disclosure of any matter may be prejudicial to the interests of the Municipality, deems it reasonable and justifiable to do so having due regard to the principles of an open and democratic society.
- 5.2 The Council or a Committee of the Council, may not for any reason whatsoever, exclude the public when considering, voting or noting any of the following matters :- (a) a draft by-law tabled in the Council;
 - (b) a budget tabled in the Council;
 - (c) the Municipality's Integrated Development Plan, or any amendment of the plan tabled in Council;
 - (d) the Municipality's Performance Management System, or any amendment of the system, tabled in Council;
 - (e) the decision to enter into a Service Delivery Agreement;
 - (f) any report on an award in terms of Supply Chain Management policy; (g) the disposal or acquisition of Municipal capital asset(s); (h) any other matter prescribed by legislation.
- 5.3 The Municipal Manager shall give notice to the public, in a manner determined by the Council, of the time, date and venue of every ordinary meeting of the Council or Committee of the Council and any special or urgent meeting of the Council or Committee of the Council, except when time constraints make this impossible.

6. Notice to attend an ordinary Council meeting

- 6.1 The Speaker shall convene meetings of the Council, on a monthly basis, through a duly signed "Notice of Council Meeting", stating the date, place and time of the meeting and accompanied by or containing the agenda of the proposed meeting.
- 6.2 Notice to attend a meeting in terms of rule 6(1) shall be given at least– (a) five calendar days prior to an ordinary meeting; and
 - (b) two calendar days/forty eight hours prior to a special meeting.

7. Special meetings

7.1 The Speaker

- (a) for the purpose of pertinent or urgent Council business
- (b) or at the request of a majority of the Councillors of the Municipality, shall call a special meeting of the Council
- 7.2 A special meeting shall be convened in compliance with rule 6(2)(b) and in terms of rule 7(1)(b) no later than four days from the date of receipt of a request.
- 7.3 A request for the calling of a special meeting, as contemplated in rule 7(1)(b), shall–
- (a) be signed by no less than 50% (fifty per centum) plus one of all Councillors of the Municipality; and
- (b) be accompanied by-
 - (i) a duly signed notice of motion; and
 - (ii)a written statement by the Councillor signing the notice of motion giving reasons as to why the intended business of the special meeting is urgent and cannot wait for an ordinary meeting of the Council.

(c) If the Speaker fails to convene a meeting in terms of this rule, the Municipal Manager shall convene such meeting and conduct an election of an acting Speaker in terms of section 41 of the Structures Act.

8. Service of notices and agenda

- 8.1 Notice to attend a meeting or any other official communication from the Council, shall be delivered
 - (a) a physical address within the area of jurisdiction of the Municipality; or
 - (b) an e-mail address; or
 - (c) by a short message service (SMS); provided that contact details shall be supplied by each Councillor to the Municipal Manager in writing within two days of a Councillors' election and, thereafter, whenever the Councillor wishes to change either address and at which address the Councillor shall accept service and or receipt of any notice to attend a meeting and any other official communication from the Council.
 - 8.2 All documentation relevant to any Council or Committee meeting shall be given to all Councillors at least five calendar days prior to an ordinary Council or Committee meeting and two calendar days prior to a special Council or special Committee meeting.
 - 8.3 All Councillors shall inform the Speaker of any change of his contact details within three days of such change.
 - 8.4 Subject to rule 5(3), notice to attend a meeting shall be displayed on the public notice boards of the Municipality.

9. Non-receipt of notice

- 9.1 A Councillor may request an investigation regarding the non-receipt of a notice to attend a meeting.
- 9.2 Non-receipt of a notice to attend a meeting, or decisions taken at such meetings, shall not affect the validity of any meeting or proceedings of Council or any of its Committees.

CHAPTER 4 - QUORUM

10. Quorum

10.1 Notwithstanding that there may be vacancies, the quorum of Council, or any of its Committees, shall be fifty percent (50%) plus one (1) of the total number of Councillors determined in accordance with the Municipality's establishment notice, or appointed to the Committee by Council, before a vote may be taken on any matter.

a) Subject to a quorum, the failure of any Councillor to vote shall not invalidate the proceedings of the Council meeting.

10.2 Notwithstanding that there may be vacancies; a majority of the number of Councillors appointed to a Committee of Council shall be present at a meeting of the Committee before a vote may be taken on any matter.

a) Subject to a quorum, the failure of any Councillor to vote shall not invalidate the proceedings of the Committee meeting.

11. Cancellation and adjournment in absence of quorum

11.1 No meeting shall take place, if no quorum is present fifteen minutes after the time at which a meeting was due to commence, unless it is unanimously agreed by the Councillors present

to allow further time not exceeding fifteen minutes for a quorum, where after if no quorum is present, the meeting shall be cancelled.

- 11.2 If during discussion on an item at any meeting of Council or any of its Committees the attention of
 - the Speaker or Chairperson is called to the number of Councillors present, he or she shall– (a) count the Councillors present;
 - (b) if it is found that there is no quorum, the Speaker or Chairperson must adjourn the meeting and allow an interval of fifteen minutes for a quorum to become present;
 - (c) if a quorum becomes present after the adjournment then the meeting shall continue;
 - (d) if no quorum becomes present after the adjournment then the Chairperson or Speaker shall forthwith adjourn the meeting.
- 11.3 When a meeting is adjourned as a result of no quorum, the meeting shall be re-convened within seven days as a continuation meeting.

CHAPTER 5 - ATTENDANCE

12. Attendance

- 12.1 All Councillors shall punctually attend and remain in attendance at each meeting of the Council and a Committee of which that Councillor is a member except when:- a) leave of absence is granted in terms of rule 13;
 - b) that Councillor is required to withdraw in terms of rule 46(2);
 - c) that Councillor is absent with the permission of the Speaker or Chairperson.
 - 12.2 Each Councillor attending any meeting of the Council or a Committee of the Council shall sign an attendance register provided for that purpose.
 - 12.3 The attendance register shall be filed in the office of the Municipal Manager.
 - 12.4 Any Councillor who is entitled to leave of absence in terms of rule 13 and no longer requires such leave may attend the meeting from which leave of absence was granted and sign the attendance register.

13. Leave of absence

- 13.1 Leave of absence shall not be granted in such a manner that more than the number required for a quorum will at any one time be absent.
- 13.2 If a Councillor is characterized by either (a), (b) or (c) below he or she shall, as soon as is reasonably possible and prior to that meeting, lodge with the Municipal Manager a written application for leave of absence from the whole or any part of the meeting concerned, which application must provide reasonable and bona fide reasons for the application, which application must provide reasonable and bona fide reasons for the application and show good cause for the granting of the application.
 - (a) is unable to attend a meeting of which notice had been given; or
 - (b) is unable to remain in attendance at a meeting; or
 - (c) will arrive after the stipulated commencement time of a meeting,
 - 13.3 The Municipal Manager shall as soon as possible inform the Speaker or Chairperson of the meeting concerned of any application for leave of absence received.
 - 13.4 The Speaker or Chairperson of the meeting concerned shall as soon as possible consider an application for leave of absence and either grant or reject the application with reasons and immediately inform the Municipal Manager of his decision.
 - 13.5 The Municipal Manager shall as soon as is reasonably possible, inform a Councillor who has applied for leave of absence of the Speaker or Chairperson's decision. The Councillor has the right to contest the decision by means of a written

submission to the Municipal Manager who will submit the matter to Council for consideration.

- A Councillor shall be deemed absent without leave from the meeting concerned where an application for leave of absence has not been granted and he or she–
 (a) failed to attend a meeting; or
 - (b) failed to remain in attendance at a meeting.
- 13.7 Where a Councillor fails to remain in attendance at a meeting (a) without being granted permission to do so; or
 (b) without obtaining permission from the Speaker or Chairperson to leave prior to the close of the meeting, the time of leaving must be recorded in the minutes of the meeting and that Councillor shall be deemed to have been absent without leave at that meeting;
- 13.8 Where a Councillor arrives late at a meeting, without obtaining permission to do so, the time of arrival and the reasons for the late attendance must be recorded in the minutes of the meeting and the Councillor may attend the meeting and sign the attendance register in terms of rule 12(2).
- 13.9 Leave of absence for two or more consecutive Council or Committee meetings shall be sanctioned by the Council or the relevant Committee.

14. Non-attendance

- 14.1 Subject to compliance with the procedure set out in rule 13, a Councillor who is absent without good cause from a meeting, of which notice has been given, shall be liable to pay a fine equivalent to one week's remuneration, which fine may be deducted from remuneration due to the Councillor concerned.
- 14.2 Where a Councillor has been absent without obtaining leave from a meeting-
 - (a) the Rules Committee as contemplated in rule 43 or the Speaker or Chairperson as the case may be, shall invite the Councillor to provide a formal explanation setting out the reasons for the Councillor's absenteeism from the meeting;
 - (b) the Speaker or Chairperson shall consider the explanation and decide whether or not the Councillor was absent with good cause, providing appropriate reasons for the decision;
 - (c) the Councillor may appeal in writing to the Speaker's or Chairperson's decision within seven days of receipt of such decision.
 - (d) the Council or Committee, as the case may be, shall-
 - (i) allow the Councillor an opportunity to make representations, oral or written; and
 - (ii) consider the Councillor's appeal, together with any comments from the Speaker or Chairperson of the meeting concerned;
 - (iii) make a finding as to whether the Councillor was absent with or without good cause.
 - 14.3 The Municipal Manager shall keep a record of all incidents in respect of which Councillors have been found to be absent or deemed to be absent without leave and without good cause and shall submit a written report to the Speaker whenever a Councillor is absent from three or more consecutive meetings which that Councillor was required to attend.
 - 14.4 Where the Speaker receives a report in terms of rule 14(3), the Speaker must submit the report to Council and direct that the matter be investigated in accordance with Item 14 of the Code of Conduct.

CHAPTER 6 - ADJOURNMENT

15. Adjourned meetings

Subject to rule 11(3), a Council or Committee meeting may, by majority vote, be adjourned to another day or hour but no later than 14 days after the original meeting.

16. Continuation meeting

- 16.1 When a meeting is adjourned, notice of the continuation meeting shall be served in terms of rule 8.
- 16.2 No business shall be transacted at a continuation meeting except such as is specified in the notice of the meeting, which was adjourned.

CHAPTER 7 - PROCEEDINGS

17. Speaker and Chairpersons of meetings

- 17.1 At every meeting of the Council, the Speaker, or if he or she is absent, an acting Speaker, shall be the Chairperson and shall perform the duties stipulated in terms of section 37 of the Structures Act and must ensure that each Councillor when taking office is given a copy of these rules and orders and the Code of Conduct.
- 17.2 The Speaker and Chairperson of Council and Committee meetings:- (a) must maintain order during meetings;
 (b) must ensure compliance in the Council with the Code of Conduct for Councillors; (c) must ensure that meetings are conducted in accordance with these standing rules and orders.
- 17.3 If the Speaker or Chairperson of the Council or Committee of the Council is absent or not available to perform the functions of Speaker or Chairperson, or during a vacancy, the Council or Committee under the direction of the Municipal Manager or his/her nominee shall elect another Councillor to act as Speaker or Chairperson as the case may be.
- 17.4 No meeting of the Council or a Committee of the Council may commence or continue unless a Speaker or Chairperson presides at a meeting.

18. Minutes

- 18.1 The proceedings of every Council meeting shall be electronically recorded and retained in accordance with the Archives and Record Service of South Africa Act, 43 of 1996.
- 18.2 Written minutes of the proceedings of each Council and Committee meeting shall be accurately recorded and retained in accordance with the Archives and Record Service of South Africa Act, 43 of 1996.
- 18.3 The approved minutes of every meeting of a Council or Committee other than inCommittee meetings shall be available to the public through the Municipal website, and upon request.
- 18.4 Where the Municipal Manager is of the opinion that any resolution or proceeding of a Council or Committee meeting may be in contravention of any law or by-law, he or she shall advise the Council or Committee accordingly and full details of such opinion shall be recorded in the minutes.

19. Order of business

19.1 The order of business at every meeting of the Council or its Executive Committee or Committee of Council is preceded by the following procedure as follows:

(a) the Speaker and the Mayor enter the meeting room and stand at their places (Council and EXCO);

- (b) the Speaker, or Chairperson, indicates to all present that the meeting is to commence shortly and requests a member to commence the meeting with a prayer; (c) short prayer;
- 19.2 The order of business at every meeting, following the procedure in 19(1) is as follows: (a) notice of meeting;
 - (b) applications for leave of absence;
 - (c) confirmation of minutes of previous meeting;
 - (d) announcements by the Chairperson;
 - (e) declarations of pecuniary or other interests;
 - (f) deputations;
 - (g) reports;
 - (h) notices of motion;
 - (i) matters arising from previous minutes; and (j) general matters of an urgent nature.
- 19.3 The Speaker or Chairperson may, in his discretion, at any stage bring forward any business that is on the agenda paper.

20. Confirmation of minutes of previous meeting

- 20.1 The minutes of every meeting shall be confirmed at the next ordinary meeting of that Council or Committee and shall be signed by the Speaker or Chairperson.
- 20.2 No motion or discussion shall be allowed upon the minutes of a previous meeting, other than relating to the accuracy of those minutes.

21. Deputations

- 21.1 A deputation wishing to address the Council or a Committee of Council shall submit a memorandum to the Municipal Manager in which is set out the representations it wishes to make.
- 21.2 A request by a deputation to address the Council or a Committee of the Council shall be approved by the Speaker or relevant Chairperson.
- 21.3 The Municipal Manager shall submit the memorandum to the Council or a Committee of the Council, which may receive the deputation.
- 21.4 Any matter requiring consideration arising from a deputation, shall not be further considered by the Council or Committee until the deputation has withdrawn provided that questions of clarity may be permitted.
- 21.5 A member of the public, other than a deputation, who wishes to speak at a Council or Committee meeting, shall obtain the permission of the Speaker or Chairperson to do so, prior to the commencement of the meeting.
- 21.6 When speaking at a Council or Committee meeting, a member of the public and a deputation must comply with any directions or orders given by the Speaker or Chairperson.
- 21.7 If a member of the public or a deputation conducts himself/herself in a disorderly and unruly manner at any time, the Speaker or Chairperson must direct that that member remove himself or be removed by a Peace Officer from the precincts.
- 21.8 Any member of the public or deputation who fails or refuses to comply with the Speaker's or Chairperson's directions in terms of rule 21(6) and rule 21(7) shall be guilty of an offence and liable on conviction to a fine or imprisonment for a period not exceeding one month or both such fine and such imprisonment.

22. Reports

22.1 Any report submitted to the Council or a Committee of the Council shall, with the exception of a report accepted by the Speaker or Chairperson as a matter of urgency, be provided to Councillors in terms of rule 8.

- 22.2 The Speaker or Chairperson shall allow debate in accordance with chapter 10 on any report submitted to the Council or a Committee of the Council, at the meeting at which that report is submitted and if the debate is incomplete or does not take place for any reason whatsoever, then the debate in respect of that report shall be held, at the next meeting.
- 22.3 Before the Council takes a decision on any of the following matters it shall first require the Executive Committee to submit to it a report and recommendation on the matter:
 - (a) the passing of by-laws;
 - (b) the approval of budgets;
 - (c) the imposition of rates and taxes, levies and duties;
 - (d) the raising of loans;
 - (e) the approval of an integrated development plan and/or any amendment to the plan; (f) the appointment and conditions of service of the Municipal Manager and any Head of Department of The Municipality.

23. Motions

- 23.1 No subject shall be brought before Council or a Committee of Council by a Councillor except by way of notice of motion.
- 23.2 A notice of motion must
 - (a) be in writing; and
 - (b) be signed by the Councillor submitting it and by another Councillor acting as seconder; and
 - (c) refer to one matter only.
 - 23.3 A notice of motion shall be lodged with the Municipal Manager before 12h00 ten calendar days prior to the next meeting, failing which the notice will be considered at the next ensuing meeting.
 - 23.4 The Municipal Manager shall–
 - (a) date and number each notice of motion;
 - (b) enter each notice of motion lodged in a register, which shall be open to inspection by any Councillor and the public; and must
 - (c) enter each notice of motion on the agenda in the order received.
- 23.5 The Speaker or Chairperson shall–

(a) read out the number of every motion and the name of the mover and seconder; (b) ascertain which motions are unopposed and these shall be passed without debate; and (c) call the movers of the opposed motions in the order they appear on the agenda.

23.6 A Councillor submitting a motion shall move such motion and shall have the right of reply. 23.7 A motion shall lapse if the Councillor and seconder who submitted it is not present at the meeting when such motion is being debated.

A Councillor shall be allowed not more than three notices of motion on the same agenda. 23.9 The Speaker or Chairperson shall not reject a motion received by him or her in terms of these rules.

24. Questions

24.1 A Councillor may put a question requiring a written reply from any political or Municipal office bearer of the Municipality concerning any matter related to the effective performance of the Municipality's functions and the exercise of its powers, provided that written notice of the question has been lodged with the Speaker or Chairperson and the

Municipal Manager at least seven days prior to the Council or Committee meeting and the Municipal Manager must ensure that the Councillor receives a written reply from that political or Municipal office bearer, at the Council or Committee meeting.

24.2 If after a question has been replied to, a Councillor is of the opinion that the reply is not clear and is ambiguous, he or she may, with the consent of the Speaker or Chairperson, request a follow-up question.

25. Supply of information to a Councillor

- 25.1 No Councillor shall approach or communicate with any officer of the Municipal administration concerning the business of the Municipality other than when exercising his rights or liberties as an ordinary member of the public.
- 25.2 A Councillor may approach and communicate with the Municipal Manager or any head of department or any officer of the Municipal administration specifically designated by the Municipal Manager or by the head of department concerned for this purpose, in order to obtain such information as he or she may reasonably require for the proper performance of his duties as a Councillor.

26. General matters of an urgent nature

- 26.1 General items of an urgent nature may be placed on an agenda by the Municipal Manager and any member of the Council with the prior consent of the Speaker or Chairperson, which consent shall not be unreasonably withheld.
- 26.2 Prior to adoption, Councillors must be afforded reasonable time to peruse and consider any report or official documents submitted to the Council.

27. Interpretation

27.1 In recognition of Individual rights, an interpreter may be requested and used in meetings of the Council and Committees of the Council.

28. In-Committee

- 28.1 Subject to rule 5, the Council or a Committee of Council may, at any time, resolve to proceed in-Committee.
- 28.2 The public shall be excluded from any in-Committee meetings.
- 28.3 The Municipal Manager or another official exempted from this rule by the Speaker or Chairperson shall not be excluded from any in-Committee meeting.
- 28.4 All proceedings in-Committee must be recorded in terms of rule 18(1) and 18(2) and shall be confidential
- 28.5 Unauthorised disclosure of any confidential matter must be dealt with in terms of the Code of Conduct.

CHAPTER 8 - VOTING

29. Decisions by voting

- 29.1 A quorum shall be present in order for a vote to be taken.
- 29.2 All questions concerning the following matters shall be determined by a decision taken by the Council with a supporting vote of a majority of the number of Councillors determined in accordance with the Municipality's establishment notice:- a) the passing of by-laws;
 - b) the approval of budgets;
 - c) the imposition of rates and other taxes, levies and duties;
 - d) the raising of loans;
 - e) the rescission of a Council resolution within 6 months of the taking thereof; and
 - f) any other matter prescribed by legislation.

- 29.3 All other questions before the Council shall be decided by a majority of the votes cast by the Councillors present.
- 29.4 If on any matter there is an equality of votes, the Speaker or Chairperson may exercise a casting vote in addition to a deliberative vote as a Councillor, provided that a Speaker or Chairperson shall not exercise a casting vote during the election of any office bearer of Council.
- 29.5 A Councillor may not vote in favour of or agree to a resolution which is before the Council or a Committee of the Council which conflicts with any legislation applicable to Local Government.

30. Method of voting

- 30.1 Voting shall be by a show of hands unless the law prescribes otherwise, or the Council or Committee by resolution of a majority of the Councillors present resolves to proceed with a secret written ballot.
- 30.2 During the taking of a vote no Councillor may leave or enter the Council chamber or Committee room.
- 30.3 The Municipal Manager or his nominee, shall count the votes cast and shall record the result of voting, but the Speaker or Chairperson shall announce the result.

31. Dissenting votes

31.1 A Councillor may request that his dissenting vote be recorded as evidence of how he or she voted on the motion.

CHAPTER 9 - REVOCATION OF COUNCIL AND COMMITTEE RESOLUTIONS

32. Revocation of Council Resolutions

- 32.1 Approval to revoke or alter a resolution of Council may not be delegated to any person or Committee.
- 32.2 Prior notice of an intention to move a motion for the revocation or alteration of a Council resolution must be given.
- 32.3 Any revocation or alteration of a Council resolution shall be made in terms of rule 29(2)(e).

33. Revocation of Committee Resolutions

- 33.1 Approval to revoke or alter a resolution of a Committee of the Council may not be delegated to any person.
- 33.2 Prior notice of an intention to move a motion for the revocation or alteration of a resolution of a Committee of the Council shall be given.
- 33.3 Any revocation or alteration of a resolution of a Committee of the Council shall be approved by a majority of the number of the members of that Committee.

CHAPTER 10 - DEBATE

34. Opportunity to speak

- 34.1 A Councillor may only speak when so directed by the Speaker or Chairperson.
- 34.2 A Councillor may indicate a desire to speak by raising his hand and awaiting the direction of the Speaker or Chairperson, which direction shall not be withheld.

- No. 2670 31
- 34.3 Councillors and Officials shall direct their address to the Speaker or Chairperson.

35. Relevance

35.1 Every Speaker shall restrict him or herself strictly to the matter under consideration.

36. Length of speeches

36.1 Other than the delivery of the Mayoral report or the presentation of the estimates of income and expenditure, no speech shall exceed five minutes in length without the consent of the Speaker or Chairperson.

37. Councillors to speak only once

37.1 A Councillor may not speak more than once on any motion or proposal unless permission to do so is granted by the Speaker or Chairperson provided that the mover of the motion may speak to the motion, shall have the right of reply and the reply shall be confined to answering previous speakers and shall not introduce any new matter into the debate.

38. Precedence of the Speaker or Chairperson

38.1 Whenever the Speaker or Chairperson rises during a debate, any Councillor then speaking or offering to speak must seat himself/herself and the Councillor must be silent, so that the Speaker or Chairperson may be heard without interruption.

39. Points of order

- 39.1 Any Councillor may raise a point of order at any time by standing to draw the attention of the Speaker or Chairperson.
- 39.2 The point of order takes precedence over everything else in the meeting and the Speaker or Chairperson must grant immediate hearing to the Councillor raising the point of order and rule accordingly.
- 39.3 The ruling of the Speaker or Chairperson on a point of order shall be final and shall not be open to discussion.

40. Explanation

40.1 Any Councillor may speak in explanation, provided that such explanation is confined to some material part of the discussion, which may have been misunderstood.

CHAPTER 11 - CONDUCT

41. General conduct

- 41.1 Councillors and Officials shall during any Council or Committee meeting-
 - (a) conduct the business in the highest decorum and integrity that the occasion deserves;
 - (b) shall, at all times adhere to the principles contained in the code of conduct and these rules and orders;
 - (c) shall at all times adhere to the rule of law and the by-laws of the Municipality;
 - (d) shall be dressed appropriately for the dignity of the meeting;
 - (e) shall not use offensive or objectionable language;

- (f) shall not use a cellular phone during, bring a firearm or any dangerous weapon into, a meeting of Council or any of its Committees;
- (g) shall not converse aloud with any person;
- (h) shall not interrupt any person whilst speaking, except to call attention-
- (i) to a point of order;
 - (ii) to a point of clarification;
 - (iii)to a question of privilege as provided for in Section 28 of the Structures Act.

42. Misconduct

- 42.1 The Speaker or Chairperson may order a Councillor to withdraw and apologise for any word, statement, opinion or gesture made by that Councillor or Official.
- 42.2 If a Councillor or Councillors, or Official or Officials, behave improperly during a meeting of Council or any of its Committees, the Speaker or Chairperson shall direct the Councillor or Councillors or official or Officials to conduct himself or themselves properly and, if speaking, to stop speaking and resume his/her seat or seats.
- 42.3 In the event of persistent disregard of the directions of the Speaker or Chairperson, the Speaker or Chairperson shall direct such Councillor or Councillors or Official or Officials to retire from the meeting and remove himself/herself or themselves from the place of meeting until the item under discussion has been finalized.
- 42.4 In the event that any misconduct by a Councillor or Councillors or Official or Officials prejudices the proceedings of the Council or Committee the Speaker or Chairperson must adjourn the meeting and any such misconduct by a Councillor or Councillors or Official or Officials must be dealt with in terms of these standing rules and orders and the Code of Conduct.
- 42.5 Any Councillor or Official who refuses to leave a meeting of the Council or a Committee of the Council when directed to do so by the Speaker or Chairperson of a meeting in terms of any rule in these rules and orders, may be forcibly removed and shall be guilty of an offence and liable on conviction to a fine or to imprisonment for a period not exceeding one month or to both such fine and such imprisonment.

CHAPTER 12 - COMMITTEES

43. Rules Committee

- 43.1 The Municipal Council may by resolution of a majority of Councillors establish a special Committee to be known as the Rules Committee to investigate and make findings on any alleged breaches of the Code of Conduct, including sanctions for non-attendance at meetings and to make recommendations regarding any other matter concerning the Rules and Orders.
- 43.2 The Rules Committee shall consist of the Speaker, the Mayor and one representative of each political party represented on the Council, such representative to be nominated from time to time by each political party.

44. Own rules

- 44.1 Every Committee of the Council shall determine its own procedures subject to any directions from Council and these standing rules and orders.
- 44.2 Chapter 10 of these rules and orders may be relaxed by a Chairperson of a Committee to accommodate interactive and effective participation, provided that the Chairperson may, at his/her discretion, apply the provisions of any rule contained in chapter 10.

45. The Chairperson

- 45.1 The Chairperson of a Committee shall–
 - (a) preside at every meeting of the Committee at which he or she is present; and
 - (b) be entitled to vote in the first instance and in the case of an equality of votes in addition to his deliberative vote, shall give a second or casting vote.
- 45.2 In his absence, the Acting or Deputy Chairperson shall have the same powers and rights of voting as those possessed by the Chairperson.

CHAPTER 13 - PECUNIARY INTEREST

46. Declaration of pecuniary interest

- 46.1 A Councillor shall disclose to the Municipal Council, or to any Committee of which that Councillor is a member, any direct or indirect personal or private business interest that that Councillor, or any spouse, partner or business associate of that Councillor may have in any matter before the Council or Committee.
- 46.2 The Councillor making a declaration shall withdraw from the proceedings of the Council or Committee unless the Council or Committee decides that the Councillor's direct or indirect interest in that matter is trivial or irrelevant.
- 46.3 A Councillor who, or whose spouse, partner, business associate or close family member, acquired or stands to acquire any direct benefit from a contract concluded with the Municipality, must disclose full particulars of the benefit of which the Councillor is aware at the first meeting of the Council at which it is possible for the Councillor to make disclosure.
- 46.4 The disclosure of interests in terms of rule 46(1) and benefit in terms of rule 46(3) does not apply to an interest or benefit which a Councillor, or a spouse, partner, business associate or close family member, has or acquires in common with other residents of the Municipality.

CHAPTER 14- BREACH AND SANCTIONS

47. Breach

47.1 Any Councillor who fails or refuses to obey any of these rules and orders, or any resolution of Council may be guilty of a breach of the Code of Conduct.

48. Sanction

48.1 Where it is alleged that a Councillor has breached these rules, the Council must, in terms of Item 14 of the Code of Conduct, investigate the alleged breach and may impose a sanction.

CHAPTER 15 - GENERAL PROVISIONS

49. Suspension of a rule or order

- 49.1 In instances of urgency or where a Council considers that adherence to a rule would be unreasonable and would prejudice the operation of a meeting of the Council, then the Council may with the approval of the majority of the number of Councillors of the Municipality and for the duration of that meeting, temporarily relax the provisions of a rule, provided that:
 - (a) Such relaxation must not be in contravention of any national or provincial legislation or any by-law of the Municipality;
 - (b) No rule may be relaxed when the removal of any political office bearer is before the Council.

- (c) The suspension or relaxation of the rule relates to an item on the agenda for the meeting of the Council or Committee of the Council; and
- (d) Rule 22 must not be suspended;
- (e) the reasons for the suspension of the rule are recorded in the minutes of the meeting.

50. Adoption as by-laws

50.1 These rules and orders shall be adopted as a by-law of the Municipality.

51. Repeal of existing by-laws

51.1 The Council's existing by-laws in respect of rules and orders are hereby repealed.

52. Short title and commencement

52.1 These standing rules and orders shall be called the Ugu Municipal Standing Rules and Orders, 2013, and shall come into operation on the date of adoption by Council, 19 September 2013.

MUNICIPAL NOTICES • MUNISIPALE KENNISGEWINGS

MUNICIPAL NOTICE 395 OF 2024

Public Notice

Msunduzi Municipality

PUBLIC NOTICE CALLING FOR INSPECTION OF THE GENERAL VALUATION ROLL AND LODGING OF OBJECTIONS

Notice is hereby given in terms of Section 49 (1) (a) (i)/78(2) of the Local Government: Municipal Property Rates Amendments Act, 2014 (Act No. 29 of 2014), hereinafter referred to as the Act, that the valuation roll for the financial period I July 2024 – 30 June 2030 is open for public inspection at the Msunduzi Municipality municipal

offices or at website www.msunduzi.gov.za from the 9^{th} of April 2024 to the 15^{th} of June 2024.

An invitation is hereby made in terms of section 49(l)(a)(ii) of the Act that any owner of a property or other person who so desires should lodge an objection with the municipal manager in respect of any matter reflected in, or omitted from, the supplementary valuation roll within the above-mentioned period, from 09h00 to 15H00 (Mondays to Fridays).

Attention is specifically drawn to the fact that in terms of Section 50(2) of the Act, an objection must be in relation to a specific individual property and not against the General Valuation Roll as such. Completed forms must be returned before 15h00 on 15th of June 2024. Inspect your property details and lodge your Objections at the following designated municipal venues:

Objection Centre	Physical Address
Real Estate & valuations office	Professor Nyemebezi Building, 4th floor, 341 Church street,
Northdale Civic Centre	Bombay Road, Northdale
Ashburton Municipal Office	Cnr. Old main Road & Hayward Drive
GEVDI Municipal Office	Imbali, Corner of Sutherland and FJ Sithole Road
Vulindlela ABM Offices	Old Edendale Road – Plessislaer
A.S Chetty Building	333 Church Street

PLEASE NOTE: Objections will not be entertained by the Municipality, unless it is timeously lodged on the prescribed objection form and submitted at the above venue or Municipal website.

FOR MORE INFO, please contact the following:

4th Floor, Valuation Division - Professor Nyembezi Centre, 341 Church Street Valuations Department on: valuations.queries@msunduzi.gov.za Ms. Chazile Ndhlovu : chazile.ndhlovu@msunduzi.gov.za or Shaun Rajah on 033 392 2274 or email <u>shaun.rajah@msunduzi.gov.za</u> Nokutula Gqiba on 033 392 2279 or email <u>nokutula.gqiba@msunduzi.gov.za</u> Thabisile Hlope on 033 392 2455 or email thabisile.hlope@msunduzi.gov.za

Municipal Manager (A) Sabelo Hlela

28-4

COMMUNITY SERVICES

Telephone/uCingo: 033 392 2880 Facsimile/iFekisi: 033 392 2419 Private Bag/Isikhwama: X321 Pietermaritzburg/ePietermaritzburg 3201



<u>Msunduzi Municipality</u>

UMASIPALA WASE MSUNDUZI

ISAZISO SOMPHAKATHI, KUBIZWA BONKE ABANTU

BAZOBONA IROLL ENEZELAYO YOKUCWANINGWA FUTHI KUFAKWE NEZI MPIKISO

Isaziso sifakwe ngokwesigaba 49(1)(a)(i) kumele sifundwe ndawonye nesigaba 78(2)

se-Local Government: Municipal Property Rates Act, 2004 (Act No. 6 of 2006), lapha

kubizwa njenge "Act" iroll yokucwaningwa kanyaka 1 July 2024- 30 June 2030, ivuliwe ukuthi ungayibona emahhovisini amasipala lawa abhalwe ngenzansi, kuzoqala ngomhlaka **9 April 2024 kuya ku 15 June 2024**. Iroll ungaphinde uyithole kwinzululwazi yakwamasipala ethi <u>www.msunduzi.gov.za</u>. Iroll yokucwaninga ingabonwa ngezikhathi zomsebenzi kusukela ku **9 April 2024 kuya ku 15 June 2024 Ngo 09h00 kuya ku 15h00** nsukuzonke, kulama hhovisi kamasipala alandelayo:

Objection Centre	Physical Address
Real Estate & valuations office	Professor Nyemebezi Building, 4th floor, 341 Church street,
Northdale Civic Centre	Bombay Road, Northdale
Ashburton Municipal Office	Cnr. Old main Road & Hayward Drive
GEVDI Municipal Office	Imbali, Corner of Sutherland and FJ Sithole Road
Vulindlela ABM Offices	Old Edendale Road – Plessislaer
A.S Chetty Building	333 Church Street

Isimemo senziwe ngokwesigaba 49(1)(a)(ii) se-Act esithi noma umuphi umnikazi wendlu ongavumelani nemali efakelwe indlu yakhe angafaka impikiso kumphathi wakwa masipala mayelana nongavumelani nakho noma umuzi wakho ungawutholi kwiroll konke lokhu kumele ukwenze maphakathi kwezikhathi ezishiwo ngaphezulu. Ukulalela kudonswa kakhulu kwisigaba 50(2) se act, impikiso kumele ibe mayelana nendlu eyodwa hhayi nge-roll iyonke. Amafomu okufaka impikiso ungawathola emahhovisini akamasipala abhalwe ngaphezulu, noma kwinzululwazi kamasipala **www.msunduzi.gov.za.**

Ifomu egcwalisiwe kumele uyihambise emahhovisini amasipala abhalwe ngaphezulu. Uma kukhona abantu abadinga usizo ngokugcwalisa amafomu, bakhona abantu ababekiwe abangasiza. Qaphela: Ifomu egcwalisiwe kumele uyihambise ehhovisini kaMasipala elibhalwe ngaphezulu lingakashayi ihora lesithathu ntambama 15h00 ngomhlaka 15 June 2024. ukuze uthole ulwazi oluthe xaxa, sicela uxhumane nalezi ezilandelayo:

4th Floor, Valuation Division - Professor Nyembezi Centre, 341 Church Street Valuations Department on: valuations.queries@msunduzi.gov.za Ms. Chazile Ndhlovu : chazile.ndhlovu@msunduzi.gov.za or Shaun Rajah on 033 392 2274 or email <u>shaun.rajah@msunduzi.gov.za</u> Nokutula Gqiba on 033 392 2279 or email <u>nokutula.gqiba@msunduzi.gov.za</u> Thabisile Hlope on 033 392 2455 or email thabisile.hlope@msunduzi.gov.za

Municipal Manager (A) Mr. Sabelo Hlela

28-4

Telephone/uCingo: 033 392 2880 Facsimile/iFekisi: 033 392 2419

COMMUNITY SERVICES

Private Bag/Isikhwama: X321 Pietermaritzburg/ePietermaritzburg 3201 MUNICIPAL NOTICE 396 OF 2024



Richmond Municipality PUBLIC NOTICE CALLING FOR INSPECTION OF SUPPLEMENTARY VALUATION ROLL AND LODGING OF ANY OBJECTIONS

NOTICE IS HEREBY GIVEN IN TERMS OF SECTION 49(1)(a)(i) READ TOGETHER WITH SECTION 78 (1) AND (2) OF THE LOCAL GOVERNMENT MUNICIPAL PROPERTY RATES ACT, ACT 6 OF 2004, HEREINAFTER REFERRED TO AS THE "ACT", THAT THE SUPPLEMENTARY VALUATION ROLL 02 FOR THE FINANCIAL YEAR **01 JULY 2023 TO 30 JUNE 2024** IS OPEN FOR PUBLIC INSPECTION AT THE FINANCIAL SERVICES DEPARTMENT OFFICE, 57 SHEPSTONE STREET, RICHMOND DURING OFFICE HOURS 08:00 TO 16:00, MONDAY TO FRIDAY FROM **18 MARCH 2024 TO 24 APRIL 2024**, IN ADDITION THE SUPPLEMENTARY VALUATION ROLL CAN BE VIEWED ON THE MUNICIPAL WEBSITE: <u>WWW.RICHMOND.GOV.ZA</u>

AN INVITATION IS HEREBY MADE IN TERMS OF SECTION 49(1)(a)(i) OF THE ACT WHICH INVITES ANY OWNER OF PROPERTY OR OTHER PERSON WHO SO DESIRES TO LODGE AN OBJECTION WITH THE MUNICIPAL MANAGER IN RESPECT OF ANY MATTER REFLECTED IN, OR OMMITTED FROM, THE VALUATION ROLL WITHIN THE ABOVE MENTIONED PERIOD.

ATTENTION IS SPECIFICALLY DRAWN TO THE FACT THAT IN TERMS OF SECTION 50(2) OF THE ACT, AN OBJECTION MUST BE LODGED IN RELATION TO A SPECIFIC INDIVIDUAL PROPERTY AND NOT JUST AGAINST THE VALUATION ROLL AS SUCH.

THE FORM FOR LODGING OF OBJECTIONS IS OBTAINABLE FROM THE FINANCE DEPARTMENT, 57 SHEPSTONE STREET, RICHMOND OR ON THE MUNICIPAL WEBSITE AT THE ADDRESS AS ABOVE.

THE COMPLETED FORMS MUST BE RETURNED TO THE MUNICIPAL MANAGER BY NO LATER THAN WEDNESDAY, **24 APRIL 2024**.

FOR ENQUIRIES PLEASE CONTACT THE DEBTORS DEPARTMENT ON 033 212 2155.

MUNICIPAL MANAGER P/Bag 1028, Richmond, 3780

PROVINCIAL NOTICES • PROVINSIALE KENNISGEWINGS

PROVINCIAL NOTICE 676 OF 2024



PUBLIC NOTICE CALLING FOR AN INSPECTION OF THE ANNUAL SUPPLEMENTARY VALUATION ROLL NO.1 AND LODGING OF OBJECTIONS

Notice is hereby given in terms of Section 49 (1)(a)(i), read together with Section 78(2) of the Local Government Municipal Property Rates Act No.6 of 2004 herein referred to as the 'Act', that a Supplementary Valuation Roll No.1 for the financial years 2023, 2024, 2025, 2026, 2027 and 2028 will be open for public inspection at the Valuation Section, Room No. 5A at the Lister Clarence Building at 221 Murchison Street, Ladysmith from 29 February 2024 to 15 April 2024.

An invitation is hereby made in terms of Section 49(1)(a)(ii), read together with Section 78(2) of the Local Government Municipal Property Rates Act No.6 of 2004, that any owner of the property or any other person who so desires should lodge an objection with the Municipal Manager in respect of any matter reflected in, or omitted from the Supplementary Valuation Roll within the above mentioned period.

Attention is specifically drawn to the fact that in terms of Section 50(2) of the Local Government Municipal Property Rates Act No.6 of 2004,that an objection must be in relation to a specific individual property and not against the Supplementary Valuation Roll as such. The form for the lodging of an objection is obtainable at the **Valuation Section**, **Room 5A** at the **Lister Clarence Building** at **221 Murchison Street**, Ladysmith.

The completed forms must be returned on/or before **Monday**, **15 April 2024** before **16:00** at the **Valuation Section**, **Room 5A** at the **Lister Clarence Building** at **221 Murchison Street**, **Ladysmith**.

Enquiries can be addressed to Mr ZM Badat at telephone no. (036) 637 2231 extension 1114 and/or Miss NP Khumalo extension 1120.

Notice No.:6/2024

Dated: 29/01/2024

S S NGIBA MUNICIPAL MANAGER

Ladysmith Gazette – Date of Publication: 22 February 2024 and 29 February 2024

Provincial Gazette: 1st available publication

28-4

PROVINCIAL NOTICE 677 OF 2024

ALFRED DUMA LOCAL MUNICIPALITY



PROPERTY RATES BY-LAW

2023/2024

Table of Contents

PREAM	/BLE	. 3
GENEF	RAL	.4
PART	1	.4
1)	DEFINITIONS	- 5
2)	GUIDING PRINCIPLES FOR THE RATING OF PROPERTY	. 5
3)	LIABILITY FOR THE PAYMENT OF PROPERTY RATES	· 7
PART 2	2	.7
PROPE	ERTIES	.7
4)	DIFFERENT CATEGORIES OF RATEABLE PROPERTY	.7
5)	PROPERTIES EXCLUDED FROM RATES: IMPERMISSIBLE RATES AND EXEMPTIONS	7
6)	MUNICIPALLY OWNED PROPERTY	. 8
PART 3	3	. 8
	GORIZATION CRITERIA TO BE APPLIED FOR THE PURPOSES OF LEVYING DIFFERENT	
7)	CRITERIA	. 8
8) RED	CRITERIA FOR THE IMPLEMENTATION OF EXEMPTIONS, REBATES, AND UCTIONS	. 8
PART 5	5	. 9
MISCE	LLANEOUS	. 9
9)	REGISTER FOR PROPERTIES	. 9
10)	COMMENCEMENT AND VALIDITY OF VALUATION ROLLS	. 9
11)	SHORT TITLE AND COMMENCEMENT	. 9

PREAMBLE

WHEREAS Section 229 of the Constitution of the Republic of South Africa empowers municipalities to levy property rates, subject to national legislation;

AND WHEREAS Section 2 of the Local Government: Municipal Property Rates Act 6 of 2004 ("MPRA") is the national legislation that empowers a municipality to levy a rate on property in its area;

AND WHEREAS Section 6(1) of the MPRA provides that a municipality must adopt bylaws to give effect to the implementation of its rates policy for the levying of rates on rateable property;

AND WHEREAS Section 6(2) of the MPRA allows for differentiation between categories of properties and categories of owners of properties;

AND WHEREAS any exemptions, rebates or reductions provided for in the property rates policy and endorsed by the bylaws must in terms of section 3(5) comply and be implemented in accordance with a prescribed national framework;

AND WHEREAS IN APPLYING these ByLaws, the Council will:

- 1. Meet the requirements of the MPRA and the Local Government: Municipal Finance Management Act ("MFMA") 56 of 2003;
- As part of each annual operating budget process, impose a rate in the rand on the market value of all rateable properties as recorded in the Municipality's valuation roll or supplementary valuation roll/s;
- 3. Review, and if necessary, adapt the rates policy annually and if necessary amend these ByLaws accordingly; and
- 4. Comply with the phasing-in arrangements as prescribed to accommodate newly rateable properties;

NOW THEREFORE the Council of the Alfred Duma Local Municipality has adopted the following Property Rates By-Laws to take effect on 24 November 2016, as per Council Resolution LC10/11/2016.

GENERAL

PART 1

1) **DEFINITIONS**

For the purpose of these Bylaws, any word or expression to which a meaning has been assigned in the MPRA shall bear the same meaning in these Bylaws unless the context indicates otherwise. Words used in the masculine gender include the feminine, the singular, the plural and vice versa.

Act means the Municipal Property Rates Act 6 of 2004.

Business in relation to a property means the use of a property for the activity of buying, selling, or trading in commodities or provision of services for value.

Child means a person under the age of 18 years, who is also unemployed.

Child-Headed Household is a household where a child (blood relative of property owner) is responsible for the care of his / her siblings or incapacitated parents.

Developer means a Township Developer, who is the owner of a property for which subdivisions have been approved for transfer in terms of Act 6 of 2008, or other legislation.

Disabled means a person who qualifies to receive relief under the Social Services Act 59 of 1992, or who has been certified as disabled by a medical practitioner.

Market Value of a property is the amount the property would have realised if sold on the date of valuation on the open market by a willing seller to a willing buyer. (See section 46 of MPRA).

Medically Boarded is a person who, due to medical reasons, has retired prematurely.

PBO includes a private school which is registered with the relevant authorities as a public benefit organisation, with a Tax Clearance Certificate from SARS.

Pensioner means a person who is registered for and in receipt of a social pension; or a person sixty (60) years of age or older, who receives a pension from a registered pension / provident / annuity fund, or interest received on a lump sum investment.

Religious in relation to property, including vacant land, means a property registered in the name of a religious community, and used primarily as a place of worship by that religious community, including an official residence occupied by an office-bearer of that community, who officiates at services and gatherings at that place of worship.

Urban Area in relation to property means properties are situated within the boundaries of the Municipality namely: Ladysmith, Indaka, Ezakheni, Ezakheni Industrial Estate, Steadville, Colenso, Nkanyezi, and Van Reenen.

Vacant Land means property on which no immovable improvements have been constructed, or any immovable improvements which are not yet occupied since commencement of construction.

2) GUIDING PRINCIPLES FOR THE RATING OF PROPERTY

- a) The Council, having exclusive power to levy a rate on property, will apply this power:
 - i) Optimally and expansively within the area of jurisdiction of the Alfred Duma Local Municipality; and
 - ii) With due regard to the total income pool of all resources of the Municipality.
- b) The rating of property will be done impartially, fairly, equitably and without bias, and these principles also apply with regard to
 - The laid down criteria for exemptions, reductions and rebates contemplated in Section 15 of the Act; and
 - ii) The exemption and exclusion from rates on certain properties contemplated in Section 17 of the Act.
- c) The Council will as part of each annual budget process, determine a rate in the rand for every category of properties;
- d) The effect of rates on the poor has been taken into account in the Municipality's Indigent Policy.All debtors in need may apply for relief under the Indigent Policy.
- e) The valuation of rateable property will be undertaken by the Council during a general valuation of all rateable properties, and a new valuation roll will be prepared every fourth year.
- f) Debits are levied monthly from July to May of each year.
- g) Supplementary valuations will be undertaken on an ongoing basis and supplementary rolls will be prepared as and when required, but at least once a year.
- h) Amendments to the valuation roll to reflect changes to the owner, address, category, extent, description or other prescribed particulars will be made annually in accordance with section 79 of the MPRA, in addition to supplementary valuations roll both hard and electronic copy of the valuation roll will be updated.

3) LIABILITY FOR THE PAYMENT OF PROPERTY RATES

- i) Rates on a property will be levied monthly by the Municipality and must be paid by the owner of the property as set out in Section 24 of the Act. Where the rates levied on a property are based on a supplementary valuation, the rates payable from one of the dates as contemplated in Section 78(4) of the MPRA as resolved by Council.
- ii) The recovery of rates by the Municipality will be in accordance with the Municipality's Credit Control and Debt Collection Bylaw.
- iii) Rates levied are payable during the financial year in eleven (11) equal payments from 31 August until 30 June of each financial year. Such amounts will be indicated on the monthly accounts supplied by the Municipality and issued to owners of property in terms of Section 27 of the Municipal Property Rates Act.
- iv) Instalments are payable on or before the last day of every month following the month when the rates were levied.
- v) Interest will be levied on all amounts received after the date determined for payment at a percentage determined by the respective Council Resolution.
- b) Annual Payment of Rates:
 - The total annual amount in respect of property rates may be paid in advance as a single amount in the relevant financial year, if so arranged between the owner of the property and the Municipality.
- c) Liability for the Payment of Rates:
 - i) The owner of the property is the person liable for the payment of the rates levied on the property as determined by section 24 of the Act.
 - ii) If an amount due for rates is unpaid by the owner, the Municipality may recover the amount from the tenant or occupier of the property in certain circumstances. The amount due for rates may also be recovered from the agent of the owner as set out in Section 29 of the Act.
 - iii) In the event of a company, close corporation, or body corporate in terms of Schedule 5 of the Sectional Titles Act 95 of 1986, it is the owner of the property. The payment of property rates is the joint responsibility of the directors/members of the legal person.
 - iv) Rates in a sectional title scheme are levied against the individual units, and not against the scheme as a whole.
 - v) Rates are collected from the owner of the unit, and not the body corporate. The body corporate may not apportion and collect rates from owners.

d) Debits on Interim Valuations:

When a property is transferred, all rates payable, due to an interim valuation, is the responsibility of the owner.

- e) Rating of property during developmental processes:
 The developer of the property is liable for the payment of all rates levied on the property until such time by means of legal registration in the Deeds Office, all the developed properties have been transferred. Rates include those in terms of the agreement between the Municipality and the developer during the developing period.
- f) Registration of Property subject to the Provision of Rates Clearance Certificate: No transfer of property to a new owner is allowed by the Deeds Office or any registration authority without the provision of a rates clearance certificate by the Council, stating that the rates are paid in full.
- g) Period of Validity:

Rates Clearance certificates are valid for a period of six (6) months.

PART 2

PROPERTIES

4) DIFFERENT CATEGORIES OF RATEABLE PROPERTY

- a. The categories of rateable property are determined according to the dominant use of the property;
- b. The categories of properties as reflected in the property rates policy will be the categories adhered to and applied by Council.
- c. The implementation of property rates will be done in terms of Council's Property Rates Policy where the criteria will be defined for exemption, rebates and reductions for every specific financial year.

5) PROPERTIES EXCLUDED FROM RATES: IMPERMISSIBLE RATES AND EXEMPTIONS

- The Council does not intend to levy rates on the properties excluded in terms of Section 17(1) of the Act.
- b. The Council accepts the principles stipulated in section 17 of the Act not to levy rates –

- i. The market value reduction (impermissible) to be applied on residential properties is determined annually by Council.
- c. The Council may in terms of the criteria as set out in its rates policy
 - ii. Exempt a specific category of owners of properties, or the owners of a specific category of properties from payment of a rate levied on their property; or
 - iii. Grant to a specific category of owners of property, or the owners of a specific category of properties, a rebate or reduction in the rates payable in respect of their properties, on application to the Municipality.

6) MUNICIPALLY OWNED PROPERTY

Council is not obligated to levy rates on Municipal owned property, in terms of section 7(2)(a) of the Act.

PART 3

CATEGORIZATION CRITERIA TO BE APPLIED FOR THE PURPOSES OF LEVYING DIFFERENT RATES

7) CRITERIA

The criteria applied by Council to determine differential rates for the different categories of properties and the owners of properties will be:

- a. To distinguish among the different categories of rateable properties as defined in Section
 8 of the Act; and
 - b. To distinguish among the different categories of owners, as defined in Section 15(2) of the Act, taking their needs and circumstances into account, but treating persons liable for rates equitably.

8) CRITERIA FOR THE IMPLEMENTATION OF EXEMPTIONS, REBATES, AND REDUCTIONS

The criteria for the implementation of exemptions, rebates, and reductions will be as set out in the Alfred Duma Local Municipality's Property Rates Policy and must also be determined by Council.

PART 5

MISCELLANEOUS

9) REGISTER FOR PROPERTIES

The Municipal Valuer must compile a register of all properties within the municipal boundaries of the Alfred Duma Local Municipality, and update such register as required.

10) COMMENCEMENT AND VALIDITY OF VALUATION ROLLS

The Fourth General Valuation Roll will come into effect on 1 July 2023, and will remain valid for the next five (5) financial years.

11) SHORT TITLE AND COMMENCEMENT

This Bylaw shall be known as the Property Rates Bylaw of the Alfred Duma Local Municipality, and shall commence on 24 November 2016.

28-4

PROVINCIAL NOTICE 678 OF 2024

KWAZULU-NATAL PROVINCIAL GAZETTE TRANSFER OF FUNDS TO MUNICIPALITIES

The Provincial Treasury hereby publishes transfers to municipalities in terms of Section 29(2)(i) of the Division of Revenue Act, 2024

Vote 10: DEPARTMENT OF SPORT, ARTS AND CULTURE

		Nam	ie:	Infrastructure - S	port and Recre	ation Infrastru	<u>icture</u>
	Information			Name of Municipality	2024/25 Allocation R'000	2025/26 Allocation R'000	2026/27 Allocation R'000
Purpose:	* New/renovated/upgraded/resourced community/school sport	A KZ	N2000	eThekwini			
	and recreation facilities	Total: Ugu M			-		
				uMdoni			
				uMzumbe			
				uMuziwabantu			
				Ray Nkonyeni Ugu District Municipality			
				Ogu District Municipality Municipalities			-
				Mshwathi			•
Measurable Outputs:	* Sport and recreation facilities constructed			Mngeni			
	(completed in communities)			Apofana			
	* Sport Development Centres/Programmes supported			Mpendle			
		B KZ	N225 I	Asunduzi			
		B KZ	N226 I	/khambathini			
			N227 I	Richmond			
1		C D	0C22 u	Mgungundlovu District Municipality			
1		Total: uThuk	kela Municip	alities	10 794	11 030	15 651
				Okhahlamba			
1				iNkosi Langalibalele			
				Alfred Duma	10 794	11 030	15 651
				uThukela District Municipality	L		
Monitoring System:	* Monthly monitoring reports provided by municipalities	Total: uMzing			· ·		-
	* Quarterly meeting held with municipality			Ndumeni			
	* Regular site inspections by departmental officials			lquthu			
	* Submission of sustainability plan by municipalities			Msinga			
	on completion of the project			Mvoti		-	-
				Mzinyathi District Municipality			
		Total: Amaju			10 000	10 000	10 000
				Newcastle	10 000	10 000	10 000
				eMadlangeni			
				Dannhauser			
				Amajuba District Municipality			
		Total: Zulula			10 794	12 662	10 000
	* Signing MOA which outlines all milestone to be achieved			eDumbe			
Conditions:				uPhongolo	10 794	12 662	10 000
	 Subject to the municipality agreeing to the facility Output to the municipality agreeing to the load for the 			AbaQulusi			
	 Subject to the municipality providing the land for the construction of the facility 			Nongoma			
	 Subject to the municipality taking ownership of the 			Ulundi			
	facility, including maintenance			Zululand District Municipality			
Allocation Criteria:	Signing of MOA which outlines all milestones	Total: uMkha			· ·	•	•
Anocation criteria:	that must be achieved			Mhlabuyalingana Iozini			
	 * Subject to the municipality agreeing to the facility 						
				Atubatuba			
	 Subject to the municipality providing the land for the construction 			Big Five Hlabisa			
	* Subject to the municipality taking ownership of the			Mkhanyakude District Municipality			
	 Subject to the municipality taking ownership of the facility, including maintenance 	Total: King C		Municipalities uMfolozi	·	· ·	-
	assity, more in memorial to a start of the			uMtolozi uMhlathuze			
Projected Life	* Current MTEF			uMnlatnuze uMlalazi	1		
Projected Life	Canan MIEI			uMialazi Mthonjaneni	1		
1				Mtnonjaneni Nkandia	1		
1				wkandia King Cetshwayo District Municipality	1		
		Total: iLemb		• • • • •	-	-	-
MTEF Allocation:		_		Vandeni			1
	R Thousan			KwaDukuza			
2024				ldwedwe			
2025				/aphumulo			
2026				Lembe District Municipality			
		Total: Harry			10 000	10 000	10 165
				Greater Kokstad			
Payment schedule:	* Payments are made, based on milestone achieved or	B KZ	2N434	uBuhlebezwe			
	progress delivered as per the programme	B KZ		uMzimkhulu	10 000	10 000	10 165
		B KZ	N436	Dr Nkosazana Dlamini Zuma			
				Harry Gwala District Municipality	1		
1		Unallocated					İ

No. 2670 **49**

PROVINCIAL NOTICE 679 OF 2024

		transport		GAZETTE	
		Department:		LGKZNG47-2024-FEB	
4		Transport Province of KwaZulu-Natal		REGION: ALL	
	SAME	Province of Kwazulu-Natal			
1)	Application Nun	nber: APP0097306	2)	Gazette Number: LGKZNG47-2024-FEB	
3)	Applicant: KP Z ID NO. 60072455		4)	Applicant Address: P O BOX 318	
		IBURG LONG DISTANCE TAXI ASSOCIATION		EDENDALE 3217	
5)	Existing Licence ID NO. NOT APP	e Holder: NOT APPLICABLE 'LICABLE	6)	Existing Licence Holder Address: NOT APPLICABLE	
7)	Type of applicat	tion: ADD AUTHORISATIONS/ROUTES	8)	Operating Licence Number: LGKZN0403001109	
9)	Vehicle Type: M	INIBUS	10)	1 X 15 (SEATED) + 0 (STANDING)	
11)	Region: UMGUN	IGUNDLOVU			
12.1	K2NPR32000882	OL98873 - FROM PIETERMARITZBURG TO HOWICK:			
	THEN LEFT INTO AND TURN LEFT LEFT INTO MOR UNDERBERG AN TOWARDS THE	D CHURCH STREET, THEN LEFT BEFORE CHOTA MOTALA E INTO R617 UNDERBERG THEN RIGHT INTO ZEEDERBERG LING STREET THEN RIGHT INTO THE HOWICK TAXI RANK. ID PROCEED ALONG TOWARDS MIDMAR DAM. TURN LEFT	RIDGE T ROAD BE ALTERN INTO R10 RLING ST	03 MIDMAR THEN RIGHT INTO R03 HOWICK AND PROCEED REET AND RIGHT INTO THE HOWICK TAXI RANK. THERE SHALL BE	
12.2	2 KZPRERC2781546 - PIETERMARITZBURG TO HARDING FROM SYMONS CENTE / PROFESSOR NYEMBEZI TAXI RANK LEFT TO PIETERMARITZ STREET, TURN LEFT INTO ALBERT LUTHULI STREET, RIGHT INTO LANGALIBALELE STREET, LEFT INTO WEST STREET, BECOMING COLLEGE ROAD AND TURN LEFT INTO ALEXANDRA ROAD BECOMING R66 PROCEED PASS RICHMOND USING R56 PROCEED AND PASS UMZIMKHULU PROCEED USING R56 AND TURN LEFT TO JOIN NATO TO HARDING PROCEED AND TURN LEFT TO JOIN HAWKINS ROAD AND TURN LEFT TO MURCHISON STREET, RIGHT TO FIELD STREET AND LEFT TO HARDING TAXI RANK.				
12.3	FROM SYMONS DURBAN ROAD JOIN R66 PASSI R66 BECOMING	JOIN N3 PROCEED ALONG N3 AND TURN LEFT TO JOIN N2 NG ESHOWE PROCEED WITH R66 BECOMING R34 PROCEE	PROCEE D AND P ESS MA	RITZ STREET, LEFT TO ALBERT LUTHULI STREET BECOMING ED AND TURN LEFT TO GINGINDLOVU TOLL PLAZA, TURN LEFT TO ASS MELMOTH USING R34 PROCEED AND TURN RIGHT TO JOIN GOGO STREET AND TURN LEFT TO AN UNNAMED STREET AND ACK USING THE SAME ROUTE.	
12.4	FROM PIETERM ROAD, TURN RIG	01 - PIETERMARITZBURG TO TUGELA FERRY AND RETURN ARITZBURG LONG DISTANCE TAXI RANK AT MASUKWANA, AHT INTO BHAMBATHA ROAD (R33), TURN RIGHT INTO DUF ERRY TAXI RANK AT TUGELA FERRY MALL AND RETURN TO	TURN LE RBAN STR	FT INTO CHURCH STREET, WHICH BECOMES CHOTA MOTALA REET (R74), TURN LEFT INTO R33, PROCEED STRAIGHT, TURN LEFT MARITZBURG ALONG THE SAME ROUTE.	
12.5	KZNNRCBC601N	IS122872 - FROM PIETERMARITZBURG TO DUNDEE VIA WA	SBANK		
	FROM CHURCH STREET TERMINAL RANK, NO, 1 TURN RIGHT INTO CHURCH STREET RIGHT INTO PINE STREET AND RIGHT AGAIN INTO BERG STREET THEN RIGHT INTO EAST STREET AND LEFT INTO CHURCH STREET TURN LEFT TOWARDS N3 FREEWAY HARRISMITH DIRECTION, CONTINUE ALONG N3 FREEWAY AND TURN LEFT INTO R103 COLENSO TOWARDS LADYSMITH. ON ARRIVAL IN LADYSMITH DRIVE ALONG SHORT STREET, THEN JOIN LYELL STREET WHICH LEADS TO CRAWSHAW STREET BECOMING N11 NEWCASTLE DIRECTION TURN RIGHT INTO R602 GLENCOE AND PROCEED ALONG THEN TURN RIGHT TOWARDS WASBANK TO DROP OFF PASSENGERS THEN DRIVE ALONG THE SAME ROUTE AND JOIN R102 TOWARDS DUNDEE TUM TIGHT INTO KAREL LANDMAN STREET AND PROCEED ON INTO VICTORIA STREET IN DUNDEE. THEN TURN LEFT INTO DUNDEE TAXI RANK.				
	STREET PAGE F ROUTE IN REVE	ROBOTS AND KARI LANDMAN STREET STRAIGHT INTO R102	2 LADYSM T TURN F	N LET THE SAME STREET THEN LEFT AGAIN INTO VICTORIA MITH THEN DRIVE BACKWARDS USING THE SAME FORWARD SIGHT INTO EAST STREET LEA INTO PIETERMARITZ STREET THEN	
12.6	FROM SYMONS LANGALIBALELE PASS RICHMON LEFT TO HIGHFI	E STREET, LEFT INTO WEST STREET, BECOMING COLLEGE D USING R56 PROCEED AND TURN RIGHT TO JOIN R612 PF LATS TAXI RAND TO DROP AND PICK PASSANGERS THEN F	ROAD A	Z STREET, TURN LEFT INTO ALBERT LUTHULI STREET, RIGHT INTO ND TURN LEFT INTO ALEXANDRA ROAD BECOMING R56 PROCEED AND UPON REACHING HIGHFLATS TURN RIGHT TO D47 AND TURN JSING THE SAME ROUTE.	
12.7	FROM SYMONS ROAD JOIN N3 F PROCEED AND	PROCEED ALONG N3 AND TURN LEFT TO JOIN N2 PROCEEI TURN LEFT TO MAIN ROAD (GOPALALL HURBANS ROAD) P SENGERS AND PICK UP PASSENGERS AND RETURN BACK.	O AND TA ROCEED	Z STREET, LEFT TO ALBERT LUTHULI STREET BECOMING DURBAN KE TONGAAT OFF RAMPTURN LEFT INTO M43 (WATSON HIGHWAY) AND TURN RIGHT TO MARKET LANE TO TONGAAT TAXI RANK	
	FROM TONGAAT HIGHWAY) PROC PROCEED PASS	T TAXI RANK INTO MARKET LANE THEN TURN LEFT INTO M CEED AND TURN RIGHT TO TONGAAT PLAZA AND JOIN N2	PROCEE	D (GOPALALL HURBANS ROAD) TURN RIGHT TO M43 (WATSON D AND TAKE N3 PIETERMARITZBURG AT SPAGHETTI JUNCTION MOTALA OFF RAMP TURN LEFT TO CHURCH STREET RIGHT INTO	

	transport Department: Transport Province of KwaZulu-Natal		GAZETTE LGKZNG47-2024-FEB REGION: ALL		
1)	Application Number: APP0097316	2)	Gazette Number: LGKZNG47-2024-FEB		
3)	Applicant: SE MATHONSI ID NO. 9005245770086 Association: PMBURG LONG DISTANCE TAXI ASSOCIATION	4)	Applicant Address: 125 PINE STREET PIETERMARITZBURG		
5)	Existing Licence Holder: NOT APPLICABLE ID NO. NOT APPLICABLE	6)	3201 Existing Licence Holder Address: NOT APPLICABLE		
7)	Type of application: ADD AUTHORISATIONS/ROUTES	8)	Operating Licence Number: LGKZN0403001376		
9)	Vehicle Type: MINIBUS	, 10)	1 X 15 (SEATED) + 0 (STANDING)		
11)	Region: UMGUNGUNDLOVU				
12.1	KZPRERC2781546 - PIETERMARITZBURG TO HARDING FROM SYMONS CENTE / PROFESSOR NYEMBEZI TAXI RANK LEFT TO PIETE LANGALIBALELE STREET, LEFT INTO WEST STREET, BECOMING COLLEGE F PASS RICHMOND USING R56 PROCEED AND PASS UMZIMKHULU PROCEED LEFT TO JOIN HAWKINS ROAD AND TURN LEFT TO MURCHISON STREET, RI	ROAD A USING	ND TURN LEFT INTO ALEXANDRA ROAD BECOMING R56 PROCEED R56 AND TURN LEFT TO JOIN N2 TO HARDING PROCEED AND TURN		
12.2	KZPRERC2781350 - PIETERMARITZBURG TO ULUNDI AND RETURN. FROM SYMONS CENTER / PROFESSOR NYEMBEZI TAXI RANK LEFT TO PIETERMARITZ STREET, LEFT TO ALBERT LUTHULI STREET BECOMING DURBAN ROAD JOIN N3 PROCEED ALONG N3 AND TURN LEFT TO JOIN N2 PROCEED AND TURN LEFT TO GINGINDLOVU TOLL PLAZA, TURN LEFT TO JOIN R66 PASSING ESHOWE PROCEED WITH R66 BECOMING R34 PROCEED AND PASS MELMOTH USING R34 PROCEED AND TURN RIGHT TO JOIN R66 BECOMING KING DINUZULU HIGHWAY AND TURN LEFT TO JOIN PRINCESS MAGOGO STREET AND TURN LEFT TO AN UNNAMED STREET AND TURN RIGHT TO ULUNDI TAXI RANK. DROP AND PICK PASSENGERS AND RETURN BACK USING THE SAME ROUTE.				
12.3	KZPRERC2781301 - PIETERMARITZBURG TO TUGELA FERRY AND RETURN. FROM PIETERMARITZBURG LONG DISTANCE TAXI RANK AT MASUKWANA, T ROAD, TURN RIGHT INTO BHAMBATHA ROAD (R33), TURN RIGHT INTO DURE INTO TUGELA FERRY TAXI RANK AT TUGELA FERRY MALL AND RETURN TO	FURN LE BAN STR	REET (R74), TURN LEFT INTO R33, PROCEED STRAIGHT, TURN LEFT		
12.4	KZNNRCBC601NS122872 - FROM PIETERMARITZBURG TO DUNDEE VIA WASBANK FROM CHURCH STREET TERMINAL RANK, NO, 1 TURN RIGHT INTO CHURCH STREET RIGHT INTO PINE STREET AND RIGHT AGAIN INTO BERG STREET THEN RIGHT INTO EAST STREET AND LEFT INTO CHURCH STREET TURN LEFT TOWARDS N3 FREEWAY HARRISMITH DIRECTION, CONTINUE ALONG N3 FREEWAY AND TURN LEFT INTO R103 COLENSO TOWARDS LADYSMITH. ON ARRIVAL IN LADYSMITH DRIVE ALONG SHORT STREET, THEN JOIN LYELL STREET WHICH LEADS TO CRAWSHAW STREET BECOMING N11 NEWCASTLE DIRECTION TURN RIGHT INTO R602 GLENCOE AND PROCEED ALONG THEN TURN RIGHT TOWARDS WASBANK TO DROP OFF PASSENGERS THEN DRIVE ALONG THE SAME ROUTE AND JOIN R102 TOWARDS DUNDEE TUM TIGHT INTO KAREL LANDMAN STREET AND PROCEED ON INTO VICTORIA STREET IN DUNDEE. THEN TURN LEFT INTO DUNDEE TAXI RANK. REVERSE ROUTE: FROM DUNDEE TAXI RANK DRIVE INTO SMITH STREET AND TURN LET THE SAME STREET THEN LEFT AGAIN INTO VICTORIA STREET PAGE ROBOTS AND KARI LANDMAN STREET STRAIGHT INTO R102 LADYSMITH THEN DRIVE BACKWARDS USING THE SAME FORWARD ROUTE IN REVERSE ON ARRIVAL IN PIETERMARITZBURG CHURCH STREET TINTO R102 LADYSMITH THEN DRIVE BACKWARDS USING THE SAME FORWARD				
12.5	LEFT INTO PINE STREET AND THEN RIGHT INTO RANK CHURCH STREET TERMINAL. KZPRERC2781497 - PIETERMARITZBURG TO HIGHFLATS FROM SYMONS CENTE / PROFESSOR NYEMBEZI TAXI RANK LEFT TO PIETERMARITZ STREET, TURN LEFT INTO ALBERT LUTHULI STREET, RIGHT INTO LANGALIBALELE STREET, LEFT INTO WEST STREET, BECOMING COLLEGE ROAD AND TURN LEFT INTO ALBERT LUTHULI STREET, RIGHT INTO LANGALIBALELE STREET, LEFT INTO WEST STREET, BECOMING COLLEGE ROAD AND TURN LEFT INTO ALBERT LUTHULI STREET, RIGHT INTO PASS RICHMOND USING R56 PROCEED AND TURN RIGHT TO JOIN R612 PROCEED AND UPON REACHING HIGHFLATS TURN RIGHT TO D47 AND TURN LEFT TO HIGHFL ATS TAXI RAND TO DROP AND PICK PASSANGERS THEN RETURN USING THE SAME ROUTE				
12.6	LEFT TO HIGHFLATS TAXI RAND TO DROP AND PICK PASSANGERS THEN RETURN USING THE SAME ROUTE. KZPRERC2781399 - PIETERMARITZBURG TO TONGAAT FROM SYMONS CENTE / PROFESSOR NYEMBEZI TAXI RANK LEFT TO PIETERMARITZ STREET, LEFT TO ALBERT LUTHULI STREET BECOMING DURBAN ROAD JOIN N3 PROCEED ALONG N3 AND TURN LEFT TO JOIN N2 PROCEED AND TAKE TONGAAT OFF RAMPTURN LEFT INTO M43 (WATSON HIGHWAY) PROCEED AND TURN LEFT TO MAIN ROAD (GOPALALL HURBANS ROAD) PROCEED AND TURN RIGHT TO MARKET LANE TO TONGAAT TAXI RANK DROP OFF PASSENGERS AND PICK UP PASSENGERS AND RETURN BACK. RETURN ROUTE FROM TONGAAT TAXI RANK INTO MARKET LANE THEN TURN LEFT INTO MAIN ROAD (GOPALALL HURBANS ROAD) TURN RIGHT TO M43 (WATSON HIGHWAY) PROCEED AND TURN RIGHT TO TONGAAT PLAZA AND JOIN N2 PROCEED AND TAKE N3 PIETERMARITZBURG AT SPAGHETTI JUNCTION PROCEED PASS MARIANHILL TOLL PLAZA PROCEED ON THE N3 AND TAKE CHOTA MOTALA OFF RAMP TURN LEFT TO CHURCH STREET RIGHT INTO PROFESSOR NYEMBEZI TAXI.				

	Department: Transport Province of KwaZulu-Natal	2)	GAZETTE LGKZNG47-2024-FEB REGION: ALL Gazette Number: LGKZNG47-2024-FEB		
1) 3)	Applicant: KP ZONDI	2) 4)	Applicant Address:		
0,	ID NO. 6007245514087 Association: PMBURG LONG DISTANCE TAXI ASSOC	,	P O BOX 318 EDENDALE 3217		
5)	Existing Licence Holder: NOT APPLICABLE ID NO. NOT APPLICABLE	6)	Existing Licence Holder Address: NOT APPLICABLE		
7)	Type of application: ADD AUTHORISATIONS/ROUTES	8)	Operating Licence Number: LGKZN0403001562		
9)	Vehicle Type: MINIBUS	10)	1 X 15 (SEATED) + 0 (STANDING)		
11)	Region: UMGUNGUNDLOVU				
12.1	K2NPR32000882OL98873 - FROM PIETERMARITZBURG TO	IOWICK:			
	FROM AN APPROVED TAXI RANK AT PROFESSOR NYEMBEZI BASEMENT TURN LEFT INTO PIETERMARITZ THEN TURN LEFT INTO SYMMON STREET THEN LEFT INTO CHURCH STREET, THEN LEFT BEFORE CHOTA MOTALA BRIDGE TO JOIN N3 FREEWAY HARRISMITH DIRECTION. PROCEED ALONG AND TURN LEFT INTO R617 UNDERBERG THEN RIGHT INTO ZEEDERBERG ROAD BECOMING MAIN ROAD IN HOWICK. PROCEED AND THEN TURN LEFT INTO MORLING STREET THEN RIGHT INTO THE HOWICK TAXI RANK. ALTERNATIVE ROUTE: ALONG N3 FREEWAY PASS THE TURN R617 UNDERBERG AND PROCEED ALONG TOWARDS MIDMAR DAM. TURN LEFT INTO R103 MIDMAR THEN RIGHT INTO R03 HOWICK AND PROCEED TOWARDS THE LEFT IN ORDER TJOIN MAIN ROAD THEN LEFT INTO MORLING STREET AND RIGHT INTO THE HOWICK TAXI RANK. THERE SHALL BE NO PICKING UP AND DROPPING OFF ALONG THIS ROUTE. NO LOADING OF PASSENGERS ON THE RETURN ROUTE				
12.2	KZPRERC2781546 - PIETERMARITZBURG TO HARDING FROM SYMONS CENTE / PROFESSOR NYEMBEZI TAXI RANK LEFT TO PIETERMARITZ STREET, TURN LEFT INTO ALBERT LUTHULI STREET, RIGHT INTO LANGALIBALELE STREET, LEFT INTO WEST STREET, BECOMING COLLEGE ROAD AND TURN LEFT INTO ALEXANDRA ROAD BECOMING R56 PROCEED PASS RICHMOND USING R56 PROCEED AND PASS UMZIMKHULU PROCEED USING R56 AND TURN LEFT TO JOIN NAT TO HARDING PROCEED AND TURN LEFT TO JOIN HAWKINS ROAD AND TURN LEFT TO MURCHISON STREET, RIGHT TO FIELD STREET AND LEFT TO HARDING TAXI RANK.				
12.3					
12.4		F MASUKWANA, TURN L RIGHT INTO DURBAN ST	EFT INTO CHURCH STREET, WHICH BECOMES CHOTA MOTALA REET (R74), TURN LEFT INTO R33, PROCEED STRAIGHT, TURN LEFT RMARITZBURG ALONG THE SAME ROUTE.		
12.5	KZNNRCBC601NS122872 - FROM PIETERMARITZBURG TO	UNDEE VIA WASBANK			
	FROM CHURCH STREET TERMINAL RANK, NO, 1 TURN RIGHT INTO CHURCH STREET RIGHT INTO PINE STREET AND RIGHT AGAIN INTO BERG STREET THEN RIGHT INTO EAST STREET AND LEFT INTO CHURCH STREET TURN LEFT TOWARDS N3 FREEWAY HARRISMITH DIRECTION, CONTINUE ALONG N3 FREEWAY AND TURN LEFT INTO R103 COLENSO TOWARDS LADYSMITH. ON ARRIVAL IN LADYSMITH DRIVE ALONG SHORT STREET, THEN JOIN LYELL STREET WHICH LEADS TO CRAWSHAW STREET BECOMING M11 NEWCASTLE DIRECTION TURN RIGHT INTO R602 GLENCOE AND PROCEED ALONG THEN TURN RIGHT TOWARDS WASBANK TO DROP OFF PASSENGERS THEN DRIVE ALONG THE SAME ROUTE AND JOIN R102 TOWARDS DUNDEE TUM TIGHT INTO KAREL LANDMAN STREET AND PROCEED ON INTO VICTORIA STREET IN DUNDEE. THEN TURN LEFT INTO DINDEE TAXI RANK. REVERSE ROUTE: FROM DUNDEE TAXI RANK DRIVE INTO SMITH STREET AND TURN LET THE SAME STREET THEN LEFT AGAIN INTO VICTORIA STREET PAGE ROBOTS AND KARI LANDMAN STREET STRAIGHT INTO R102 LADYSMITH THEN DRIVE BACKWARDS USING THE SAME FORWARD				
	ROUTE IN REVERSE ON ARRIVAL IN PIETERMARITZBURG LEFT INTO PINE STREET AND THEN RIGHT INTO RANK CH		RIGHT INTO EAST STREET LEA INTO PIETERMARITZ STREET THEN L.		
12.6	LANGALIBALELE STREET, LEFT INTO WEST STREET, BECC PASS RICHMOND USING R56 PROCEED AND TURN RIGHT LEFT TO HIGHFLATS TAXI RAND TO DROP AND PICK PASS	MING COLLEGE ROAD	TZ STREET, TURN LEFT INTO ALBERT LUTHULI STREET, RIGHT INTO ND TURN LEFT INTO ALEXANDRA ROAD BECOMING R56 PROCEED AND UPON REACHING HIGHFLATS TURN RIGHT TO D47 AND TURN USING THE SAME ROUTE.		
12.7	LEFT TO HIGHFLATS TAXI RAND TO DROP AND PICK PASSANGERS THEN RETURN USING THE SAME ROUTE. KZPRERC2781399 - PIETERMARITZBURG TO TONGAAT FROM SYMONS CENTE / PROFESSOR NYEMBEZI TAXI RANK LEFT TO PIETERMARITZ STREET, LEFT TO ALBERT LUTHULI STREET BECOMING DURBAN ROAD JOIN N3 PROCEED ALONG N3 AND TURN LEFT TO JOIN N2 PROCEED AND TAKE TONGAAT OFF RAMPTURN LEFT INTO M43 (WATSON HIGHWAY) PROCEED AND TURN LEFT TO MAIN ROAD (GOPALALL HURBANS ROAD) PROCEED AND TURN RIGHT TO MARKET LANE TO TONGAAT TAXI RANK DROP OFF PASSENGERS AND PICK UP PASSENGERS AND RETURN BACK. RETURN ROUTE FROM TONGAAT TAXI RANK INTO MARKET LANE THEN TURN LEFT INTO MAIN ROAD (GOPALALL HURBANS ROAD) TURN RIGHT TO M43 (WATSON HIGHWAY) HIGHWAY) PROCEED AND TURN RIGHT TO TONGAAT PLAZA AND JOIN N2 PROCEED AND TAKE N3 PIETERMARITZBURG AT SPAGHETTI JUNCTION				

3		transport		GAZETTE	
9		Department:		LGKZNG47-2024-FEB	
4	Alternative State	Transport Province of KwaZulu-Natal		REGION: ALL	
1)	Application Nur	nber: APP0097462	2)	Gazette Number: LGKZNG47-2024-FEB	
, 3)	Applicant: KP Z ID NO. 6007245	514087	4)	Applicant Address: P O BOX 318	
	Association: PN	IBURG LONG DISTANCE TAXI ASSOCIATION		EDENDALE 3217	
5)	Existing Licenc ID NO. NOT APP	e Holder: NOT APPLICABLE PLICABLE	6)	Existing Licence Holder Address: NOT APPLICABLE	
7)	Type of applicat	tion: ADD AUTHORISATIONS/ROUTES	8)	Operating Licence Number: LGKZN0403001332	
9)	Vehicle Type: N	INIBUS	10)	1 X 15 (SEATED) + 0 (STANDING)	
11)	Region: UMGUN				
12.1	K2NPR32000882	OL98873 - FROM PIETERMARITZBURG TO HOWICK:			
	FROM AN APPROVED TAXI RANK AT PROFESSOR NYEMBEZI BASEMENT TURN LEFT INTO PIETERMARITZ THEN TURN LEFT INTO SYMMON STREET THEN LEFT INTO CHURCH STREET, THEN LEFT BEFORE CHOTA MOTALA BRIDGE TO JOIN N3 FREEWAY HARRISMITH DIRECTION, PROCEED ALONG AND TURN LEFT INTO R017 UNDERBERG THEN RIGHT INTO ZEEDERBERG ROAD BECOMING MAIN ROAD IN HOWICK. PROCEED AND THEN TURN LEFT INTO MORLING STREET THEN RIGHT INTO THE HOWICK TAXI RANK. ALTERNATIVE ROUTE: ALONG N3 FREEWAY PASS THE TURN R617 UNDERBERG AND PROCEED ALONG TOWARDS MIDMAR DAM. TURN LEFT INTO R03 MIDMAR THEN RIGHT INTO R03 HOWICK AND PROCEED TOWARDS THE LEFT IN ORDER TO JOIN MAIN ROAD THEN LEFT INTO MORLING STREET AND RIGHT INTO THE HOWICK TAXI RANK. ALTERNATIVE ROUTE: NO PICKING UP AND DROPPING OFF ALONG THIS ROUTE. NO LOADING OF PASSENGERS ON THE RETURN ROUTE				
12.2	FROM SYMONS LANGALIBALELE PASS RICHMON	E STREET, LEFT INTO WEST STREET, BECOMING COLLEC	GE ROAD A	7Z STREET, TURN LEFT INTO ALBERT LUTHULI STREET, RIGHT INTO ND TURN LEFT INTO ALEXANDRA ROAD BECOMING R56 PROCEED R56 AND TURN LEFT TO JOIN N2 TO HARDING PROCEED AND TURN 9 FIELD STREET AND LEFT TO HARDING TAXI RANK.	
12.3	KZPRERC2781350 - PIETERMARITZBURG TO ULUNDI AND RETURN. FROM SYMONS CENTER / PROFESSOR NYEMBEZI TAXI RANK LEFT TO PIETERMARITZ STREET, LEFT TO ALBERT LUTHULI STREET BECOMING DURBAN ROAD JOIN N3 PROCEED ALONG N3 AND TURN LEFT TO JOIN N2 PROCEED AND TURN LEFT TO GINGINDLOVU TOLL PLAZA, TURN LEFT TO JOIN R66 PASSING ESHOWE PROCEED WITH R66 BECOMING R34 PROCEED AND PASS MELMOTH USING R34 PROCEED AND TURN RIGHT TO JOIN R66 BECOMING KING DINUZULU HIGHWAY AND TURN LEFT TO JOIN PRINCESS MAGGOS STREET AND TURN LEFT TO AN UNNAMED STREET AND TURN RIGHT TO ULUNDI TAXI RANK. DROP AND PICK PASSENGERS AND RETURN BACK USING THE SAME ROUTE.				
12.4	FROM PIETERM ROAD, TURN RI		A, TURN LE URBAN STF	FT INTO CHURCH STREET, WHICH BECOMES CHOTA MOTALA REET (R74), TURN LEFT INTO R33, PROCEED STRAIGHT, TURN LEFT IMARITZBURG ALONG THE SAME ROUTE.	
12.5		IS122872 - FROM PIETERMARITZBURG TO DUNDEE VIA V			
	FROM CHURCH STREET TERMINAL RANK, NO, 1 TURN RIGHT INTO CHURCH STREET RIGHT INTO PINE STREET AND RIGHT AGAIN INTO BERG STREET THEN RIGHT INTO EAST STREET AND LEFT INTO CHURCH STREET TURN LEFT TOWARDS N3 FREEWAY HARRISMITH DIRECTION, CONTINUE ALONG N3 FREEWAY AND TURN LEFT INTO RIO3 COLENSO TOWARDS LADYSMITH. ON ARRIVAL IN LADYSMITH DRIVE ALONG SHORT STREET, THEN JOIN LYELL STREET WHICH LEADS TO CRAWSHAW STREET BECOMING N11 NEWCASTLE DIRECTION TURN RIGHT INTO R602 GLENCOE AND PROCEED ALONG THEN TURN RIGHT TOWARDS WASBANK TO DROP OFF PASSENGERS THEN DRIVE ALONG THE SAME ROUTE AND JOIN R102 TOWARDS DUNDEE TUM TIGHT INTO KAREL LANDMAN STREET AND PROCEED ON INTO VICTORIA STREET IN DUNDEE. THEN TURN LEFT INTO DUNDEE TAXI RANK. REVERSE ROUTE: FROM DUNDEE TAXI RANK DRIVE INTO SMITH STREET AND TURN LET THE SAME STREET THEN LEFT AGAIN INTO VICTORIA STREET PAGE ROBOTS AND KARI LANDMAN STREET STRAIGHT INTO R102 LADYSMITH THEN DRIVE BACKWARDS USING THE SAME FORWARD ROUTE IN REVERSE ON ARRIVAL IN PIETERMARITZBURG CHURCH STREET TURN RIGHT INTO EAST STREET LEA INTO PIETERMARITZ STREET THEN LEFT INTO PINE STREET AND HEN RIGHT INTO R102 LADYSMITH THEN DRIVE BACKWARDS USING THE SAME FORWARD ROUTE IN REVERSE ON ARRIVAL IN PIETERMARITZBURG CHURCH STREET TURN RIGHT INTO EAST STREET LEA INTO PIETERMARITZ STREET THEN LEFT INTO PINE STREET AND HEN RIGHT INTO RAVE CHURCH STREET TURN RIGHT INTO EAST STREET LEA INTO PIETERMARITZ STREET THEN LEFT INTO PINE STREET AND THEN RIGHT INTO RAVE CHURCH STREET TERMINAL.				
12.6	KZPRERC27813 FROM SYMONS ROAD JOIN N3 F PROCEED AND DROP OFF PASS RETURN ROUTE FROM TONGAA' HIGHWAY) PRO PROCEED PASS	99 - PIETERMARITZBURG TO TONGAAT CENTE / PROFESSOR NYEMBEZI TAXI RANK LEFT TO PI ROCEED ALONG N3 AND TURN LEFT TO JOIN N2 PROCE TURN LEFT TO MAIN ROAD (GOPALALL HURBANS ROAD) SENGERS AND PICK UP PASSENGERS AND RETURN BAC T TAXI RANK INTO MARKET LANE THEN TURN LEFT INTO CEED AND TURN RIGHT TO TONGAAT PLAZA AND JOIN V	ETERMARIT ED AND TA PROCEED K. MAIN ROAI 12 PROCEE	" IZ STREET, LEFT TO ALBERT LUTHULI STREET BECOMING DURBAN KE TONGAAT OFF RAMPTURN LEFT INTO M43 (WATSON HIGHWAY) AND TURN RIGHT TO MARKET LANE TO TONGAAT TAXI RANK D (GOPALALL HURBANS ROAD) TURN RIGHT TO M43 (WATSON D AND TAKE N3 PIETERMARITZBURG AT SPAGHETTI JUNCTION MOTALA OFF RAMP TURN LEFT TO CHURCH STREET RIGHT INTO	
12.7	KZPRERC27814 FROM SYMONS LANGALIBALELE PASS RICHMON	97 - PIETERMARITZBURG TO HIGHFLATS CENTE / PROFESSOR NYEMBEZI TAXI RANK LEFT TO PIE E STREET, LEFT INTO WEST STREET, BECOMING COLLEC	SE ROAD A	Z STREET, TURN LEFT INTO ALBERT LUTHULI STREET, RIGHT INTO ND TURN LEFT INTO ALEXANDRA ROAD BECOMING R56 PROCEED AND UPON REACHING HIGHFLATS TURN RIGHT TO D47 AND TURN USING THE SAME ROUTE.	

		transport Department: Transport Province of KwaZulu-Natal		GAZETTE LGKZNG47-2024-FEB REGION: ALL
1)	Application Num	nber: APP0133443	2)	Gazette Number: LGKZNG47-2024-FEB
3)	Applicant: NN K ID NO. 64050411 Association: KW		4)	Applicant Address: P O BOX 494 KWANGWANASE KWAZULU-NATAL 3973
5)	Existing Licence ID NO. NOT APP	e Holder: NOT APPLICABLE PLICABLE	6)	Existing Licence Holder Address: NOT APPLICABLE
7)	Type of applicat	ion: ADD AUTHORISATIONS/ROUTES	8)	Operating Licence Number: LGKZN0603000249
9)	Vehicle Type: M	INIBUS	10)	1 X 15 (SEATED) + 0 (STANDING)
11)	Region: UMKHA	NYAKUDE	,	
12.1	FROM MANGUZI PHELANDABA CI EMAKHABELENI LOCATION AND PROCEED STRA D21 A TAR ROAL NDUMO AND RE JOZINI MALL ANI TAXI RANK WITH ALTERNATIVE R FROM MANGUZI STRAIGHT TOW. PROCEED STRA PROCEED STRA TO P522(2, TOW. OKHAYENI PRIM RETURN BACK S	LINIC AND ESICABAZINI THEN TURN LEFT TO D1894 A , ZAMAZAMA CLINIC AND ZAMAZAMA PRIMARY SCHO PRCCEED STRAIGHT TOWARDS WELCOME PRIMARY JIGHT TOWARDS MA-MFENE PRIMARY ON THE LEFT, F, 0, PROCEED STRAIGHT THEN TURN LEFT TO D9, STAI TURN, CONTINUE STRAIGHTS TOWARDS MAKHONYE D DROP OFF PASSENGER AND PROCEED TO JOZINI E JOUT PICKING UP ANY PASSENGERS. OUTE TAXI RANK TURN LEFT TO P22/5, TOWARDS ENGEN I ARDS SKHEMELELE, PICK UP AND DROP OFF OF PAS JIGHT, TOWARDS MAKHANA PRIMARY SCHOOL AND M JIGHT THEN TURN RIGHT TO SHOPPING CENTRE (ENC ARDS BAMBANANA TVET CAMPUS ON THE RIGHT, TU JARY SCHOOL CROSS JOZINI BRIDGE, PROCEED STR SAME ROUTE WITHOUT PICKING UP ANY PASSANGER	IND THEN PRO OL, PROCEED SCHOOL AND PROCEED STR RT DROPPING INI LOCATION, ENTER BP GAF GARAGE, EZAN SENGERS, PR SENGERS, PR JEN GARAGEJ IRN LEFT TO PA AIGHT TOWAD	4E LEFT, PROCEED STRAIGHT TOWARDS EZANGOMENI, CEED STRAIGHT TOWARDS KWA-LULWANE LOCATION, STRAIGHT TOWARDS MBOZA LOCATION, KWA-MAHLANGU MADONELA CLINIC. AT THE Y-JUNCTION SLIDE TO THE LEFT AND AIGHT TOWARDS KWA-MABASO LOCATION THEN TURN LEFT TO OFF ONLY NO PICKING UP OF PASSENGERS ON D9 TOWARDS TURN RIGHT TO P449, PROCEEED STRAIGHT, TURN RIGHT TO YAGE AND OFFLOAD PASSENGERS AND RETUN BACK TO MANGUZI NGOMENI, PHELANDABA CLINIC, ESICABAZINI, PROCEED OCEED STRAIGHT THEN TURN RIGHT TO P435 TOWARDS INDUMO, IMARY SCHOOL, PROCEED STRAIGHT THEN TURN RIGHT D1851, AND MAKE A RETURN BACK SAME ROUTE AND TURN RIGHT BACK 522/1, PROCEED STRAIGHT TOWARDS MGANWININI LODGE, YS JOZINI, ENTER BP GARAGE OFFLOAD PASSENGERS AND
12.2	FROM MANGUZI SLIDE TO THE R	IGHT AND PROCEED STRAIGHT TOWARDS BHEKABAI	NTU LOCATION	RAGE ON THE LEFT PROCEED STRAIGHT, TURN RIGHT TO D1861, N, CROSS MADLANKUNZI RIVER/ BRIDGE AND PROCEEED D MAKE A U-TURN AT MATEKENYENI AND RETURN BACK SAME
12.3	FROM MANGUZI TOWARDS DUM STRAIGHT TOW	ANGEZE HIGH SCHOOL ON THE LEFT AND COMMUNIT	TY SPORTS GR	RAGE ON THE LEFT PROCEED STRAIGHT, TURN LEFT TO D1882 ROUND AND COMMUNITY HALL ON THE RIGHT, PROCEED IT TOWARDS MPHOPHOMENI CLINIC, TURN RIGHT TO THE CLINIC SING THE SAME ROUTE.

X		transport		0 A 7FTTF	
2				GAZETTE	
1		Department: Transport		LGKZNG47-2024-FEB	
-	AND ALLE ALLE	Province of KwaZulu-Natal		REGION: ALL	
1)	Application Nur	nber: APP0129720	2)	Gazette Number: LGKZNG47-2024-FEB	
3)	Applicant: A ZIH ID NO. 69071853 Association: Mil		4)	Applicant Address: P O BOX 207 MBAZWANA	
5)	Existing Licenc ID NO. NOT APF	e Holder: NOT APPLICABLE ² LICABLE	6)	3974 Existing Licence Holder Address: NOT APPLICABLE	
7)	Type of applica	tion: ADD AUTHORISATIONS/ROUTES	8)	Operating Licence Number: LGKZN0603000576	
9)	Vehicle Type: N	IINIBUS	10)	1 X 15 (SEATED) + 0 (STANDING)	
11)	Region: UMKHA	NYAKUDE			
12.1	FROM MBAZWA	10 - MBAZWANA TO RICHARDS BAY NA TAXI RANK TURN LEFT INTO P447, TURN LEFT INTO F R614 TURN RIGHT INTO CENTRAL ARTERIAL AND RIGHT D RICHARDS BAY TAXI RANK DROP OFF AND RETURN W	INTO BULL	LUHLUWE TURN LEFT INTO N2 PASS MTUBATUBA, THEN TURN ION BOULEVARD AND THAN TURN RIGHT INTO KRUGER RAND NGERS USING THE SAME ROUTES.	
12.2	2 KZPRERC2788259 - MBAZWANA TO MIDDLEBURG FROM MBAZWANA TAXI RANK TURN LEFT INTO P447 STRAIGHT AND CROSS R22 STRAIGHT JOIN P449 PROCEED PASS JOZINI MALL, THEN TURN LEFT INTO R522/58 PASS JOZINI OLD SHOPPING CENTRE, NKONKONI PROCEED AND RIGHT INTO N2 NORTH STRAIGHT UP TO PHONGOLA PASS TSHELEJUBA HOSPITAL PASS MAHAMBA STRAIGHT UP TO THE END N2 THAN JOIN N17 PASS ERMELO TURN RIGHT INTO N11 PASS HEDRIN UP TO MIDDLEBURG TAXI RANK AND RETURN WITH PASSENGERS USING THE SAME ROUTES.				
12.3	FROM APPROV			ROAD INTO P447 PROCEED ALONG DROP/PICK STRAIGHT TO PROCEED ALONG DROP/PICK TO MANABA STORE AND RETURN ON	
12.4	FROM APPROV	24 - MBAZWANA TO MADONELA ED TAXI RANK MBAZWANA INTO LEFT P748 THEN RIGHT CEED TO D1835 AND RETURN WITH SAME ROUTE.	TURN R22	TURN LEFT MBUZINI ROAD D2054 PROCEED TO MANABA AND TURN	
12.5	KZPRERC28512 FROM MSELENI CLINIC AND RE		A STORE T	JRN LEFT STRAIGHT TO D1835 PROCEED TO 34 TO MADONELA	
12.6	FROM APPROV	34 - MBAZWANA TO NTSHONGWE ED TAXI RANK MBAZWANA INTO LEFT P748 THEN CROSS HONGWE AND RETURN ON THE SAME ROUTE IN REVERS		ROAD INTO P447 PROCEED ALONG DROP/PICK STRAIGHT TO T- SSENGERS.	
12.7	FROM APPROV	N L2105 PROCEED DROP/PICK PASS SPHAHLENI PRIMAR		THE CIRCLE ALSO P748 PROCEED STRAIGHT ALONG DROP/PICK TO T-JUNCTION SPHAHLENI AND RETURN ON THE SAME ROUTE IN	
12.8	FROM APPROV			OAD PROCEED ALONG DROP/PICK TURN RIGHT L1379 JUST CHOOL AND RETURN ON THE SAME ROUTE IN REVERSE.	
12.9	FROM APPROV	28 - MBAZWANA TO ENQENI ED TAXI RANK MBAZWANA INTO LEFT P748 THEN RIGHT NG DROP/PICK PASS EMABOMVINI TARVEN TO EZINQEN		ROAD INTO THE CIRCLE LEADING TOWARD D1848 PROCEED IRN ON THE SAME ROUTE IN REVERSE.	
12.10	FROM MSELENI	77 - MSELENI TO NJINJI HOSPITAL RANK D1885 INTO RIGHT TURN R22 ROAD PR NJINJI AND RETURN ON THE SAME ROUTE INREVERSE V	ROCEED ST	RAIGHT DROP/PICK ALONG TURN LEFT L3019 STRAIGHT ALONG NGERS.	
12.11	FROM APPROVI DROP/PICK TUP		HOOL, MNT	ROAD THROUGH CIRCLE PROCEED STRAIGHT ALONG R22 ROAD ANENKOSI SCHOOL PROCEED DROP/PICK THEN TURN LEFT T REVERSE WITH PASSENGERS.	
	FROM MANZIME			K/DROP ALONG TURN RIGHT R22 ROAD PICK/DROP PROCEED ON THE SAME ROUTE IN REVERSE WITH PASSENGERS.	

		transport Department: Transport Province of KwaZulu-Natal		GAZETTE LGKZNG47-2024-FEB REGION: ALL		
1)	Application Nur	nber: APP0133486	2)	Gazette Number: LGKZNG47-2024-FEB		
3)	Applicant: RN B ID NO. 59110307 Association: KV		4)	Applicant Address: PO BOX 08 KWANGWANASE 3973		
5)	Existing Licence ID NO. NOT APP	e Holder: NOT APPLICABLE PLICABLE	6)	Existing Licence Holder Address: NOT APPLICABLE		
7)	Type of applicat	tion: ADD AUTHORISATIONS/ROUTES	8)	Operating Licence Number: LGKZN0603000589		
9)	Vehicle Type: M	IINIBUS	10)	1 X 15 (SEATED) + 0 (STANDING)		
11)	Region: UMKHA	NYAKUDE				
12.1	 ZPRERC2950694 - KWA-NGWANASE TO JOZINI MALL FROM MANGUZI TAXI RANK TURN LEFT TO R22/5 TOWARDS ENGEN GARAGE ON THE LEFT, PROCEED STRAIGHT TOWARDS EZANGOMENI, PHELANDABA CLINIC AND ESICABAZINI THEN TURN LEFT TO D1894 AND THEN PROCEED STRAIGHT TOWARDS KWA-LULWANE LOCATION, EMAKHABELENI, ZAMAZAMA CLINIC AND ZAMAZAMA PRIMARY SCHOOL, PROCEED STRAIGHT TOWARDS MB0ZA LOCATION, KWA-MAHLANGU LOCATION AND PRCCEED STRAIGHT TOWARDS WELCOME PRIMARY SCHOOL AND MADONELA CLINIC. AT THE Y-JUNCTION SLIDE TO THE LEFT AND PROCEED STRAIGHT TOWARDS MAMFENE PRIMARY ON THE LEFT, PROCEED STRAIGHT TOWARDS KWA-LUCATION, KWA-MAHLANGU LOCATION AND PRCCEED STRAIGHT THEN TURN LEFT TO 9, START DROPPING OFF ONLY NO PICKING UP OF PASSENGERS ON D9 TOWARDS NDUMO AND RETURN, CONTINUE STRAIGHTS TOWARDS MAKHONYENI LOCATION, TURN RIGHT TO P449, PROCEED STRAIGHT, TURN RIGHT TO JOZINI MALL AND DROP OFF PASSENGER AND PROCEED TO JOZINI ENTER BP GARAGE AND OFFLOAD PASSENGERS AND RETUN BACK TO MANGUZI TAXI RANK WITHOUT PICKING UP ANY PASSENGERS. ALTERNATIVE ROUTE FROM MANGUZI TAXI RANK TURN LEFT TO P225, TOWARDS ENGEN GARAGE, EZANGOMENI, PHELANDABA CLINIC, ESICABAZINI, PROCEED STRAIGHT TOWARDS MAKHANA PRIMARY SCHOOL AND MALABENI PRIMARY SCHOOL, PROCEED STRAIGHT THEN TURN RIGHT D1851, PROCEED STRAIGHT TO HAND RIMARY SCHOOL AND MALABENI PRIMARY SCHOOL, PROCEED STRAIGHT THEN TURN RIGHT D1851, PROCEED STRAIGHT TO HURN RIGHT TO SHOPPING OFF OF PASSENGERS, PROCEED STRAIGHT THEN TURN RIGHT D1851, PROCEED STRAIGHT TO HURN RIGHT TO SHOPPING CENTRE (ENGEN GARAGE) AND MAKE A RETURN BACK SAME ROUTE AND MARGUZI TAXI RANK TURN LEFT TO P225, TOWARDS ENGEN GARAGE, RECEED STRAIGHT THEN TURN RIGHT TONR RIGHT D1851, PROCEED STRAIGHT TO SHOPPING CENTRE (ENGEN GARAGE) AND MAKE A RETURN BACK SAME ROUTE AND TURN RIGHT D1851, PROCEED STRAIGHT TO HURN RIGHT TO SHOPPING CENTRE (ENGEN GARAGE) AND MAKE A RETURN BACK SAME ROUTE AND TURN RIGHT BACK TO P522/2, TOWARDS BAMBANANA TVET CAMPUS ON THE RIGHT, TURN LEFT TO P522/1, PROCEED STRAI					
12.2	FROM MANGUZ SLIDE TO THE R	RIGHT AND PROCEED STRAIGHT TOWARDS BHEKABA	NTU LOCATION	RAGE ON THE LEFT PROCEED STRAIGHT, TURN RIGHT TO D1861, N, CROSS MADLANKUNZI RIVER/ BRIDGE AND PROCEEED D MAKE A U-TURN AT MATEKENYENI AND RETURN BACK SAME		
12.3	KZPRERC2950792 - KWA-NGWANASE TO MPHOPHOMENI FROM MANGUZI TAXI RANK TURN LEFT TO P22/5, PROCEED TOWARDS ENGEN GARAGE ON THE LEFT PROCEED STRAIGHT, TURN LEFT TO D1882 TOWARDS DUMANGEZE HIGH SCHOOL ON THE LEFT AND COMMUNITY SPORTS GROUND AND COMMUNITY HALL ON THE RIGHT, PROCEED STRAIGHT TOWARDS MANGAKULANA PRIMARY ON THE RIGHT, PROCEED STRAIGHT TOWARDS MPHOPHOMENI CLINIC, TURN RIGHT TO THE CLINIC AND MAKE A U-TURN AT THE CLINIC AND RETURN BACK TO MANGUZI TAXI RANK USING THE SAME ROUTE.					

		transport		GAZETTE	
2		Department:		LGKZNG47-2024-FEB	
4		Transport Province of KwaZulu-Natal		REGION: ALL	
1)	Application Nur	nber: APP0133577	2)	Gazette Number: LGKZNG47-2024-FEB	
3)	Applicant: BM D ID NO. 4907255 Association: PM		4)	Applicant Address: 2 PAT WARMBACK DRIVE HAYFIELDS	
5)	Existing Licenc ID NO. NOT APF	e Holder: NOT APPLICABLE PLICABLE	6)	3201 Existing Licence Holder Address: NOT APPLICABLE	
7)	Type of applicat	tion: ADD AUTHORISATIONS/ROUTES	8)	Operating Licence Number: LGKZN0403002161	
9)	Vehicle Type: M	IINIBUS TAXI	10)	1 X 9-16 (SEATED) + 0 (STANDING)	
11)	Region: UMGUN	IGUNDLOVU			
12.1	1 KZPRERC2781546 - PIETERMARITZBURG TO HARDING FROM SYMONS CENTE / PROFESSOR NYEMBEZI TAXI RANK LEFT TO PIETERMARITZ STREET, TURN LEFT INTO ALBERT LUTHULI STREET, RIGHT INTO LANGALIBALELE STREET, LEFT INTO WEST STREET, BECOMING COLLEGE ROAD AND TURN LEFT INTO ALEXANDRA ROAD BECOMING R56 PROCEED PASS RICHMOND USING R56 PROCEED AND PASS UMZIMKHULU PROCEED USING R56 AND TURN LEFT TO JOIN N2 TO HARDING PROCEED AND TURN LEFT TO JOIN HAWKINS ROAD AND TURN LEFT TO MURCHISON STREET, RIGHT TO FIELD STREET AND LEFT TO HARDING TAXI RANK.				
12.2	KZPRERC2781350 - PIETERMARITZBURG TO ULUNDI AND RETURN. FROM SYMONS CENTER / PROFESSOR NYEMBEZI TAXI RANK LEFT TO PIETERMARITZ STREET, LEFT TO ALBERT LUTHULI STREET BECOMING DURBAN ROAD JOIN N3 PROCEED ALONG N3 AND TURN LEFT TO JOIN N2 PROCEED AND TURN LEFT TO GINGINDLOVU TOLL PLAZA, TURN LEFT TO JOIN R66 PASSING ESHOWE PROCEED WITH R66 BECOMING R34 PROCEED AND PASS MELMOTH USING R34 PROCEED AND TURN RIGHT TO JOIN R66 BECOMING KING DINUZULU HIGHWAY AND TURN LEFT TO JOIN PRINCESS MAGOGO STREET AND TURN LEFT TO AN UNNAMED STREET AND TURN RIGHT TO ULUNDI TAXI RANK. DROP AND PICK PASSENGERS AND RETURN BACK USING THE SAME ROUTE.				
12.3	KZPRERC27813 FROM PIETERM ROAD, TURN RI	01 - PIETERMARITZBURG TO TUGELA FERRY AND RET ARITZBURG LONG DISTANCE TAXI RANK AT MASUKWA	URN. NA, TURN LE DURBAN STF	FT INTO CHURCH STREET, WHICH BECOMES CHOTA MOTALA REET (R74), TURN LEFT INTO R33, PROCEED STRAIGHT, TURN LEFT	
12.4	2100GG11008Z1	0049563 - PIETERMARITZBURG- JOHANNESBURG			
	OUTBOUND ROUTE: FROM CHURCH ST RANK NO 2 ONTO CHURCH ST, RIGHT INTO WEST ST, RIGHT INTO VICTORIA RD, LEFT INTO CHATTERTON RD, INTO TOWN BUSH RD ONTO N3 NORTH BOUND INTO M2 INTO RISSIK ST LEFT INTO JEPPE ST, RIGHT INTO SAUER ST, RIGHT INTO BREE ST, LEFT INTO WANDERERS S' TO WANDERERS STREET TAXI RANK IN JOHANNESBURG.				
	INBOUND ROUT FROM WANDER PIETERMARITZ	'E: ERS TAXI RANK IN JOHANNESBURG ONTO N3 INTO BH ST, LEFT INTO PINE ST, TO CHURCH ST RANK NO 2	AMBATHA RC	INTO CHURCH ST, RIGHT INTO OTTO ST, LEFT INTO	
12.5	FROM SYMONS LANGALIBALELE PASS RICHMON	E STREET, LEFT INTO WEST STREET, BECOMING COLL	EGE ROAD AI 2 PROCEED	Z STREET, TURN LEFT INTO ALBERT LUTHULI STREET, RIGHT INTO ND TURN LEFT INTO ALEXANDRA ROAD BECOMING R56 PROCEED AND UPON REACHING HIGHFLATS TURN RIGHT TO D47 AND TURN JSING THE SAME ROUTE.	
12.6	FROM SYMONS ROAD JOIN N3 F PROCEED AND DROP OFF PASS RETURN ROUTE FROM TONGAA	ROCEED ALONG N3 AND TURN LEFT TO JOIN N2 PRO TURN LEFT TO MAIN ROAD (GOPALALL HURBANS ROA SENGERS AND PICK UP PASSENGERS AND RETURN N2 TAXI RANK INTO MARKET LANE THEN TURN LEFT INT	CEED AND TA D) PROCEED ACK. O MAIN ROAL	Z STREET, LEFT TO ALBERT LUTHULI STREET BECOMING DURBAN KE TONGAAT OFF RAMPTURN LEFT INTO M43 (WATSON HIGHWAY) AND TURN RIGHT TO MARKET LANE TO TONGAAT TAXI RANK O (GOPALALL HURBANS ROAD) TURN RIGHT TO M43 (WATSON O AND TAKE N3 PIETERMADIT/RIJEC AT SPACHETTI UNCTION	
	PROCEED PASS			D AND TAKE N3 PIETERMARITŻBURG AT SPAGHETTI JUNCTION MOTALA OFF RAMP TURN LEFT TO CHURCH STREET RIGHT INTO	
12.7	2100GG3100LI10	0049560 - PIETERMARITZBURG –UMTATA			
	OUTBOUND RO	UTE:			
				NTO JABU NDLOVU ST, LEFT INTO CHIEF ALBERT LUTHULI ST, N2 SOUTH BOUND, TO APPROVED TAXI RANK AT UMTATA.	
	INBOUND ROUT	E:			
	RD, RIGHT ONT			O RICHMOND RD, INTO ALEXANDRA RD, LEFT INTO CAMPS DRIFT EFT INTO LANGALIBALELE ST, LEFT INTO RETIEF ST LEFT INTO	

ð		transport		GAZETTE
2		Transport Province of KwaZulu-Natal		REGION: ALL
1)	Application Nur	nber: APP0133578	2)	Gazette Number: LGKZNG47-2024-FEB
3)	Applicant: BM D ID NO. 49072553 Association: PM		4)	Applicant Address: 2 PAT WARMBACK DRIVE HAYFIELDS
5)	Existing Licence ID NO. NOT APP	e Holder: NOT APPLICABLE PLICABLE	6)	3201 Existing Licence Holder Address: NOT APPLICABLE
7)	Type of applicat	tion: ADD AUTHORISATIONS/ROUTES	8)	Operating Licence Number: LGKZN0403001162
9) 11)	Vehicle Type: M Region: UMGUN		10)	1 X 15 (SEATED) + 0 (STANDING)
12.1	FROM SYMONS LANGALIBALELE PASS RICHMON	E STREET, LEFT INTO WEST STREET, BECOMING COLLE	EGE ROAD A CEED USING	Z STREET, TURN LEFT INTO ALBERT LUTHULI STREET, RIGHT INTO ND TURN LEFT INTO ALEXANDRA ROAD BECOMING R56 PROCEED R56 AND TURN LEFT TO JOIN N2 TO HARDING PROCEED AND TURN FIELD STREET AND LEFT TO HARDING TAXI RANK.
12.2				
12.3	FROM PIETERM ROAD, TURN RI	GHT INTO BHAMBATHA ROAD (R33), TURN RIGHT INTO	NA, TURN LE	FT INTO CHURCH STREET, WHICH BECOMES CHOTA MOTALA REET (R74), TURN LEFT INTO R33, PROCEED STRAIGHT, TURN LEFT MARITZBURG ALONG THE SAME ROUTE.
12.4	INTO TUGELA FERRY TAXI RANK AT TUGELA FERRY MALL AND RETURN TO PIETERMARITZBÜRG ALONG THE SAME ROUTE. 2100GG11008Z10049563 - PIETERMARITZBURG- JOHANNESBURG OUTBOUND ROUTE: FROM CHURCH ST RANK NO 2 ONTO CHURCH ST, RIGHT INTO WEST ST, RIGHT INTO VICTORIA RD, LEFT INTO CHATTERTON RD, INTO TOWN BUSH RD ONTO N3 NORTH BOUND INTO M2 INTO RISSIK ST LEFT INTO JEPPE ST, RIGHT INTO SAUER ST, RIGHT INTO BREE ST, LEFT INTO WANDERERS ST TO WANDERERS STREET TAXI RANK IN JOHANNESBURG. INBOUND ROUTE: FROM WANDERERS TAXI RANK IN JOHANNESBURG ONTO N3 INTO BHAMBATHA RD INTO CHURCH ST, RIGHT INTO OTTO ST, LEFT INTO PIETERMARITZ ST, LEFT INTO PINE ST, TO CHURCH ST RANK NO 2			
12.5	KZPRERC27814 FROM SYMONS LANGALIBALELE PASS RICHMON	97 - PIETERMARITZBURG TO HIGHFLATS CENTE / PROFESSOR NYEMBEZI TAXI RANK LEFT TO F STREET, LEFT INTO WEST STREET, BECOMING COLLE	EGE ROAD A	Z STREET, TURN LEFT INTO ALBERT LUTHULI STREET, RIGHT INTO ND TURN LEFT INTO ALEXANDRA ROAD BECOMING R56 PROCEED AND UPON REACHING HIGHFLATS TURN RIGHT TO D47 AND TURN JSING THE SAME ROUTE.
12.6	FROM SYMONS ROAD JOIN N3 F PROCEED AND DROP OFF PASS RETURN ROUTE FROM TONGAAT HIGHWAY) PRO PROCEED PASS	PROCEED ALONG N3 AND TURN LEFT TO JOIN N2 PROC TURN LEFT TO MAIN ROAD (GOPALALL HURBANS ROAD SENGERS AND PICK UP PASSENGERS AND RETURN BA TAXI RANK INTO MARKET LANE THEN TURN LEFT INTO CEED AND TURN RIGHT TO TONGAAT PLAZA AND JOIN	CEED AND TA D) PROCEED ACK. O MAIN ROAI N2 PROCEEI	Z STREET, LEFT TO ALBERT LUTHULI STREET BECOMING DURBAN KE TONGAAT OFF RAMPTURN LEFT INTO M43 (WATSON HIGHWAY) AND TURN RIGHT TO MARKET LANE TO TONGAAT TAXI RANK D (GOPALALL HURBANS ROAD) TURN RIGHT TO M43 (WATSON D AND TAKE N3 PIETERMARITZBURG AT SPAGHETTI JUNCTION MOTALA OFF RAMP TURN LEFT TO CHURCH STREET RIGHT INTO

1		transport		GAZETTE
Q		Department:		LGKZNG47-2024-FEB
Ę	ALL SALE	Transport Province of KwaZulu-Natal		REGION: ALL
1)	Application Nur	nber: APP0142062	2)	Gazette Number: LGKZNG47-2024-FEB
3)	Applicant: M ZU ID NO. 42091152 Association: PN		4)	Applicant Address: P O BOX 8969 CUMBERWOOD PIETERMARITZBURG 3235
5)	Existing Licence ID NO. NOT APP	e Holder: NOT APPLICABLE PLICABLE	6)	Existing Licence Holder Address: NOT APPLICABLE
7)	Type of applicat	tion: ADD AUTHORISATIONS/ROUTES	8)	Operating Licence Number: LGKZN0403001725
9)	Vehicle Type: N	IINIBUS	, 10)	1 X 15 (SEATED) + 0 (STANDING)
11)	Region: UMGUN	NGUNDLOVU		
12.1	KZNNRCBC601N	IS122872 - FROM PIETERMARITZBURG TO DUNDEE VIA WAS	BANK	
	THEN RIGHT IN N3 FREEWAY AI LYELL STREET ALONG THEN T	TO EAST STREET AND LEFT INTO CHURCH STREET TURN LE ND TURN LEFT INTO R103 COLENSO TOWARDS LADYSMITH. WHICH LEADS TO CRAWSHAW STREET BECOMING N11 NEW JRN RIGHT TOWARDS WASBANK TO DROP OFF PASSENGEF	FT TOV ON ARI CASTLI	T RIGHT INTO PINE STREET AND RIGHT AGAIN INTO BERG STREET (ARDS N3 FREEWAY HARRISMITH DIRECTION, CONTINUE ALONG RIVAL IN LADYSMITH DRIVE ALONG SHORT STREET, THEN JOIN E DIRECTION TURN RIGHT INTO R602 GLENCOE AND PROCEED I DRIVE ALONG THE SAME ROUTE AND JOIN R102 TOWARDS DRIA STREET IN DUNDEE. THEN TURN LEFT INTO DUNDEE TAXI
	STREET PAGE F ROUTE IN REVE LEFT INTO PINE	RSE ON ARRIVAL IN PIETERMARITZBURG CHURCH STREET STREET AND THEN RIGHT INTO RANK CHURCH STREET TE	LADYSN TURN F	AITH THEN DRIVE BACKWARDS USING THE SAME FORWARD RIGHT INTO EAST STREET LEA INTO PIETERMARITZ STREET THEN
12.2	FROM SYMONS DURBAN ROAD JOIN R66 PASSI R66 BECOMING	NG ESHOWE PROCEED WITH R66 BECOMING R34 PROCEED	PROCEE AND PA	D AND TURN LEFT TO GINGINDLOVU TOLL PLAZA, TURN LEFT TO ASS MELMOTH USING R34 PROCEED AND TURN RIGHT TO JOIN 30GO STREET AND TURN LEFT TO AN UNNAMED STREET AND
12.3	FROM SYMONS LANGALIBALELE PASS RICHMON	E STREET, LEFT INTO WEST STREET, BECOMING COLLEGE F	ROAD A	Z STREET, TURN LEFT INTO ALBERT LUTHULI STREET, RIGHT INTO ND TURN LEFT INTO ALEXANDRA ROAD BECOMING R56 PROCEED AND UPON REACHING HIGHFLATS TURN RIGHT TO D47 AND TURN JSING THE SAME ROUTE.
12.4	FROM SYMONS ROAD JOIN N3 F PROCEED AND DROP OFF PAS: RETURN ROUTE FROM TONGAA' HIGHWAY) PRO PROCEED PASS	PROCEED ALONG N3 AND TURN LEFT TO JOIN N2 PROCEED TURN LEFT TO MAIN ROAD (GOPALALL HURBANS ROAD) PR SENGERS AND PICK UP PASSENGERS AND RETURN BACK. TAXI RANK INTO MARKET LANE THEN TURN LEFT INTO MA CEED AND TURN RIGHT TO TONGAAT PLAZA AND JOIN N2 P MARIANHILL TOLL PLAZA PROCEED ON THE N3 AND TAKE	AND TA OCEED IN ROAI ROCEE	Z STREET, LEFT TO ALBERT LUTHULI STREET BECOMING DURBAN KE TONGAAT OFF RAMPTURN LEFT INTO M43 (WATSON HIGHWAY) AND TURN RIGHT TO MARKET LANE TO TONGAAT TAXI RANK O (GOPALALL HURBANS ROAD) TURN RIGHT TO M43 (WATSON O AND TAKE N3 PIETERMARITZBURG AT SPAGHETTI JUNCTION MOTALA OFF RAMP TURN LEFT TO CHURCH STREET RIGHT INTO
12.5		/EMBEZI TAXI RANK. 46 - PIETERMARITZBURG TO HARDING		
12.5	FROM SYMONS LANGALIBALELE PASS RICHMON LEFT TO JOIN H	CENTE / PROFESSOR NYEMBEZI TAXI RANK LEFT TO PIETE E STREET, LEFT INTO WEST STREET, BECOMING COLLEGE I D USING RAGE PROCEED AND PASS UMZIMKHULU PROCEED AWKINS ROAD AND TURN LEFT TO MURCHISON STREET, RI	ROAD A	Z STREET, TURN LEFT INTO ALBERT LUTHULI STREET, RIGHT INTO ND TURN LEFT INTO ALEXANDRA ROAD BECOMING R56 PROCEED R56 AND TURN LEFT TO JOIN N2 TO HARDING PROCEED AND TURN FIELD STREET AND LEFT TO HARDING TAXI RANK.
12.6	FROM PIETERM ROAD, TURN RI		BAN STF	FT INTO CHURCH STREET, WHICH BECOMES CHOTA MOTALA REET (R74), TURN LEFT INTO R33, PROCEED STRAIGHT, TURN LEFT MARITZBURG ALONG THE SAME ROUTE.
12.7	2100GG2100LP1	0049550 - PIETERMARITZBURG - UNDERBERG VIA BULWER	(ASSOC	IATION LIMIT: MAXIMUM 12 VEHICLES PER DAY)
		UTE: FROM CHURCH ST TERMINAL NO 1 ONTO CHURCH ST, PPROVED TAXI RANK IN BULWER CONTINUE ON R617 TO AF		NTO KEAT ST, INTO EDENDALE RD INTO MR 7, LEFT INTO R 617 D TAXI RANK IN UNDERBURG.
	BULWER TAXI R	E: FROM APPROVED TAXI RANK IN UNDERBURG ONTO R 61 ANK, PROCEED ALONG R 617, LEFT INTO MR7 INTO EDEND/ ST, LEFT INTO PINE ST TO CHURCH ST TERMINAL NO 1.	7 TO AP ALE RD,	PROVED TAXI RANK AT BULWER. NO DROP OFF, ONLY PICK UP AT RIGHT INTO CHURCH ST, LEFT INTO EAST ST, LEFT INTO
12.8	2100GG2207XJ1	0049536 - PIETERMARITZBURG - EMPANGENI (ASSOCIATION	RESTR	ICTION: MAXIMUM 6 VEHICLES PER DAY)
		UTE: FROM CHURCH ST RANK NO. 3 INTO OLD MARKET ST, LI ST, INTO ALAN PATON ST ONTO N3, ONTO N2 TAKE OFF R		NRIETTA ST, RIGHT INTO JABU NDLOVU ST, LEFT INTO CHIEF MAIN RD (R34) EMPANGENI TO APPROVED TAXI RANK AT
	RD (OLD GREYT RIGHT INTO OT	OWN RD), INTO CHURCH ST, RIGHT INTO EAST ST, LEFT INT	O PIET	AIN RD (R34) ONTO N2 ONTO N3 TAKE OFF RAMP AT BHAMBATHA ERMARITZ ST LEFT INTO BOSHOFF ST RIGHT INTO CHURCH ST, CHURCH ST, RIGHT INTO WEST ST, LEFT INTO LANGALIBALELE ST,

	transport Department: Transport Province of KwaZulu-Natal		GAZETTE LGKZNG47-2024-FEB REGION: ALL
1)	Application Number: APP0134445	2)	Gazette Number: LGKZNG47-2024-FEB
3)	Applicant: S ZONDI ID NO. 7203275601089 Association: PMBURG LONG DISTANCE TAXI ASSOCIATION	4)	Applicant Address: P O BOX 69 EDENDALE PIETERMARITZBURG
5)	Existing Licence Holder: NOT APPLICABLE ID NO. NOT APPLICABLE	6)	3201 Existing Licence Holder Address: NOT APPLICABLE
7)	Type of application: ADD AUTHORISATIONS/ROUTES	8)	Operating Licence Number: LGKZN0403001372
9)	Vehicle Type: MINIBUS	10)	1 X 15 (SEATED) + 0 (STANDING)
11)	Region: UMGUNGUNDLOVU		
12.1	KZPRERC2781497 - PIETERMARITZBURG TO HIGHFLATS FROM SYMONS CENTE / PROFESSOR NYEMBEZI TAXI RANK LEFT ' LANGALIBALELE STREET, LEFT INTO WEST STREET, BECOMING CŬ PASS RICHMOND USING R56 PROCEED AND TURR RIGHT TO JOIN LEFT TO HIGHFLATS TAXI RAND TO DROP AND PICK PASSANGERS	OLLEGE ROAD AN R612 PROCEED A	ND TURN LEFT INTO ALEXANDRA ROAD BECOMING R56 PROCEED AND UPON REACHING HIGHFLATS TURN RIGHT TO D47 AND TURN
12.2	KZPRERC2781350 - PIETERMARITZBURG TO ULUNDI AND RETURN. FROM SYMONS CENTER / PROFESSOR NYEMBEZI TAXI RANK LEF DURBAN ROAD JOIN N3 PROCEED ALONG N3 AND TURN LEFT TO J JOIN R66 PASSING ESHOWE PROCEED WITH R66 BECOMING R34 R R66 BECOMING KING DINUZULU HIGHWAY AND TURN LEFT TO JOI TURN RIGHT TO ULUNDI TAXI RANK. DROP AND PICK PASSENGER:	T TO PIETERMAR JOIN N2 PROCEE PROCEED AND PA N PRINCESS MAG	D AND TURN LEFT TO GINGINDLOVU TOLL PLAZA, TURN LEFT TO ASS MELMOTH USING R34 PROCEED AND TURN RIGHT TO JOIN SOGO STREET AND TURN LEFT TO AN UNNAMED STREET AND
12.3	KZPRERC2781301 - PIETERMARITZBURG TO TUGELA FERRY AND I FROM PIETERMARITZBURG LONG DISTANCE TAXI RANK AT MASU' ROAD, TURN RIGHT INTO BHAMBATHA ROAD (R33), TURN RIGHT IN INTO TUGELA FERRY TAXI RANK AT TUGELA FERRY MALL AND RE	KWANA, TURN LE	EET (R74), TURN LEFT INTO R33, PROCEED STRAIGHT, TURN LEFT
12.4	KZPRERC2781399 - PIETERMARITZBURG TO TONGAAT FROM SYMONS CENTE / PROFESSOR NYEMBEZI TAXI RANK LEFT ' ROAD JOIN N3 PROCEED ALONG N3 AND TURN LEFT TO JOIN N2 P PROCEED AND TURN LEFT TO MAIN ROAD (GOPALALL HURBANS F DROP OFF PASSENGERS AND PICK UP PASSENGERS AND RETURI RETURN ROUTE FROM TONGAAT TAXI RANK INTO MARKET LANE THEN TURN LEFT HIGHWAY) PROCEED AND TURN RIGHT TO TONGAAT PLAZA AND J PROCEED PASS MARIANHILI TOLL PLAZA PROCEED ON THE N3 AN PROFESSOR NYEMBEZI TAXI RANK.	ROCEED AND TA ROAD) PROCEED N BACK. INTO MAIN ROAE IOIN N2 PROCEEE	KE TONGÁAT OFF RAMPTURN LEFT INTO M43 (WATSON HIGHWAY) AND TURN RIGHT TO MARKET LANE TO TONGAAT TAXI RANK) (GOPALALL HURBANS ROAD) TURN RIGHT TO M43 (WATSON) AND TAKE N3 PIETERMARITZBURG AT SPACHETTI JUNCTION
12.5	KZPRERC2781546 - PIETERMARITZBURG TO HARDING FROM SYMONS CENTE / PROFESSOR NYEMBEZI TAXI RANK LEFT LANGALIBALELE STREFT.LEFT INTO WEST STREET, BECOMING C PASS RICHMOND USING R56 PROCEED AND PASS UMZIMKHULU P LEFT TO JOIN HAWKINS ROAD AND TURN LEFT TO MURCHISON ST	OLLEGE ROAD AN ROCEED USING F	ND TURN LEFT INTO ALEXANDRA ROAD BECOMING R56 PROCEED R56 AND TURN LEFT TO JOIN N2 TO HARDING PROCEED AND TURN

	transport Department: Transport Province of KwaZulu-Na	atal	GAZETTE LGKZNG47-2024-FEB REGION: ALL
1)	Application Number: APP0164000	2)	Gazette Number: LGKZNG47-2024-FEB
3)	Applicant: KB NDLOVU ID NO. 6003025385087 Association: INGWAVUMA TAXI ASSOCIATION	4)	Applicant Address: PO BOX 6841 NDUMO 3994
5)	Existing Licence Holder: NOT APPLICABLE ID NO. NOT APPLICABLE	6)	Existing Licence Holder Address: NOT APPLICABLE
7)	Type of application: ADD AUTHORISATIONS/R	OUTES 8)	Operating Licence Number: LGKZN0603000817
9)	Vehicle Type: MINIBUS	10)	1 X 15 (SEATED) + 0 (STANDING)
11)	Region: UMKHANYAKUDE		
12.1	RETIEF, TURN RIGHT INTO N17 PASS ERMELO VIA	IRG TURN LEFT INTO P522/1 PASS TRICHARD VIA BETHAL N17 VIA KI O PARK CITY IN JOHANNESBURG	NKONKONI TURN RIGHT TO N2, PASS PONGOLA PASS PIET INROSS ALENDRA AND SPRINGS. OR TURN TO JOE SLOVO TURN LEFT TO WOLMARANS AND TURN

	transport Department: Transport Province of KwaZulu-Natal		GAZETTE LGKZNG47-2024-FEB REGION: ALL
1)	Application Number: APP0164002	2)	Gazette Number: LGKZNG47-2024-FEB
3)	Applicant: SB KHUMALO ID NO. 7207195329085 Association: INGWAVUMA TAXI ASSOCIATION	4)	Applicant Address: PO BOX 6845 NDUMO KWAZULU NATAL
			3964
5)	Existing Licence Holder: NOT APPLICABLE ID NO. NOT APPLICABLE	6)	Existing Licence Holder Address: NOT APPLICABLE
7)	Type of application: ADD AUTHORISATIONS/ROUTES	8)	Operating Licence Number: LGKZN0603000821
9)	Vehicle Type: MINIBUS	10)	1 X 15 (SEATED) + 0 (STANDING)
11)	Region: UMKHANYAKUDE		
12.1	KZPRERC2722844 - BHAMBANANA TO JOHANNESBURG FROM BHAMBANANA TAXI RANK TO JOHANNESBURG TURN LEFT IN RETIEF, TURN RIGHT INTO N17 PASS ERMELO VIA TRICHARD VIA BE TURN LEFT TO RISSIK TURN RIGHT DE VILLIERS TO PARK CITY IN JO LEFT TO HARRISON TO DE VILLIERS TO PARK CITY IN JOHANNESBU RETURN BACK SAME ROUTE.	ETHAL N17 VIA P DHANNESBURG	KINROSS ALENDRA AND SPRINGS.

	transport Department: Transport Province of KwaZulu-Natal		GAZETTE LGKZNG47-2024-FEB REGION: ALL
1)	Application Number: APP0164001	2)	Gazette Number: LGKZNG47-2024-FEB
3)	Applicant: GM ZIKHALI ID NO. 6610145340089 Association: INGWAVUMA TAXI ASSOCIATION	4)	Applicant Address: P O BOX 2210 INGWAVUMA 3968
5)	Existing Licence Holder: NOT APPLICABLE ID NO. NOT APPLICABLE	6)	Existing Licence Holder Address: NOT APPLICABLE
7)	Type of application: ADD AUTHORISATIONS/ROUTES	8)	Operating Licence Number: LGKZN0603000884
9) 11)	Vehicle Type: MINIBUS Region: UMKHANYAKUDE	10)	1 X 15 (SEATED) + 0 (STANDING)
12.1	KZPRERC2722844 - BHAMBANANA TO JOHANNESBURG FROM BHAMBANANA TAXI RANK TO JOHANNESBURG TURN LEFT IN RETIEF, TURN RIGHT INTO N17 PASS ERMELO VIA TRICHARD VIA B TURN LEFT TO RISSIK TURN RIGHT DE VILLIERS TO PARK CITY IN J LEFT TO HARRISON TO DE VILLIERS TO PARK CITY IN JOHANNESBI RETURN BACK SAME ROUTE.	ETHAL N17 VIA H	KINROSS ALENDRA AND SPRINGS.

2		transport Department: Transport Province of KwaZulu-Natal		GAZETTE LGKZNG47-2024-FEB REGION: ALL
1)	Application Nur	nber: APP0164948	2)	Gazette Number: LGKZNG47-2024-FEB
3)	Applicant: NA S ID NO. 62092754 Association: IN		4)	Applicant Address: PO BOX 6841 NDUMO KWAZULU-NATAL 3996
5)	Existing Licenc ID NO. NOT APP	e Holder: NOT APPLICABLE PLICABLE	6)	Existing Licence Holder Address: NOT APPLICABLE
7)	Type of applicat	tion: ADD AUTHORISATIONS/ROUTES	8)	Operating Licence Number: LGKZN0603000886
9)	Vehicle Type: M	INIBUS	10)	1 X 15 (SEATED) + 0 (STANDING)
11)	Region: UMKHA	NYAKUDE		
12.1	FROM BHAMBAI RETIEF, TURN F TURN LEFT TO I	RIGHT INTO N17 PASS ERMELO VIA TRICHARD VIA BI RISSIK TURN RIGHT DE VILLIERS TO PARK CITY IN J SON TO DE VILLIERS TO PARK CITY IN JOHANNESBL	ETHAL N17 VIA H OHANNESBURG	S NKONKONI TURN RIGHT TO N2, PASS PONGOLA PASS PIET KINROSS ALENDRA AND SPRINGS. OR TURN TO JOE SLOVO TURN LEFT TO WOLMARANS AND TURN

	transport Department: Transport Province of KwaZulu-Natal		GAZETTE LGKZNG47-2024-FEB REGION: ALL
1)	Application Number: APP0164768	2)	Gazette Number: LGKZNG47-2024-FEB
3)	Applicant: HE MAKHANYA ID NO. 9008075806087 Association: MBAZWANA TAXI ASSOCIATION	4)	Applicant Address: PO BOX 207 MBAZWANA 3974
5)	Existing Licence Holder: NOT APPLICABLE ID NO. NOT APPLICABLE	6)	Existing Licence Holder Address: NOT APPLICABLE
7)	Type of application: ADD AUTHORISATIONS/ROUTES	8)	Operating Licence Number: LGKZN0603000649
9)	Vehicle Type: MINIBUS	10)	1 X 15 (SEATED) + 0 (STANDING)
11)	Region: UMKHANYAKUDE		
12.1	22079A2206LS10053130 - MBAZWANA TAXI RANK TO DURBAN FROM TAXI RANK TURN LEFT TO R22 ALONG N2 DIRECT TO TURN LI TURN LEFT TO R102 DROP THE PASSENGER AT YMCA	EFT TO M41 ALC	DNG TURN LEFT TO M4 ALONG TURN RIGHT TO M17 W GRAY ROAD
12.2	22079A11008Z10151378 - MBAZWANA TO JOHANNESBURG MBAZWANA TAXI ASSOCIATION TO GP RANK, GAUTENG. FROM MBAZWANA TAXI ASSOCIATION TURN LEFT D447 INTO JOZINI N2 NORTH VIA PHONGOLA VIA TSHELEJUBA HOSPITAL, VIA MAHAMI TRICHARDT VIA KING ROASE VIA LESLEY, VIA SPRINGS VIA BENONI WALMARUS STREET AND TURN TO WANDERERS STREET TO THE P.	BA AND THE EN VIA GERMISTO	D OF N2/START N17 VIA EMELO PROCEED TO N17 BETHAL VIA N, TAKE COMMERCIAL STREET STRAIGHT AND RIGHT TO
12.3	KZPRERC2788210 - MBAZWANA TO RICHARDS BAY FROM MBAZWANA TAXI RANK TURN LEFT INTO P447, TURN LEFT INT LEFT AND JOIN R614 TURN RIGHT INTO CENTRAL ARTERIAL AND RI TURN LEFT INTO RICHARDS BAY TAXI RANK DROP OFF AND RETUR	GHT INTO BULL	ION BOULEVARD AND THAN TURN RIGHT INTO KRUGER RAND
12.4	KZPRERC2788259 - MBAZWANA TO MIDDLEBURG FROM MBAZWANA TAXI RANK TURN LEFT INTO P447 STRAIGHT AND INTO R522/58 PASS JOZINI OLD SHOPPING CENTRE, INKONKONI PRC TSHELEJUBA HOSPITAL PASS MAHAMBA STRAIGHT UP TO THE END MIDDLEBURG TAXI RANK AND RETURN WITH PASSENGERS USING T	CEED AND RIG	HT INTO N2 NORTH STRAIGHT UP TO PHONGOLA PASS N17 PASS ERMELO TURN RIGHT INTO N11 PASS HEDRIN UP TO

	transport Department: Transport Province of KwaZulu-Natal		GAZETTE LGKZNG47-2024-FEB REGION: ALL
1)	Application Number: APP0164695	2)	Gazette Number: LGKZNG47-2024-FEB
3)	Applicant: MD NJOKWENI ID NO. 6104065470084 Association: INGWAVUMA TAXI ASSOCIATION	4)	Applicant Address: PO BOX 522 INGWAVUMA 3968
5)	Existing Licence Holder: NOT APPLICABLE ID NO. NOT APPLICABLE	6)	Existing Licence Holder Address: NOT APPLICABLE
7)	Type of application: ADD AUTHORISATIONS/ROUTES	8)	Operating Licence Number: LGKZN0603000899
9)	Vehicle Type: MINIBUS	10)	1 X 15 (SEATED) + 0 (STANDING)
11)	Region: UMKHANYAKUDE		
12.1	KZPRERC2722844 - BHAMBANANA TO JOHANNESBURG FROM BHAMBANANA TAXI RANK TO JOHANNESBURG TURN LEFT II RETIEF, TURN RIGHT INTO N17 PASS ERMELO VIA TRICHARD VIA E TURN LEFT TO RISSIK TURN RIGHT DE VILLIERS TO PARK CITY IN LEFT TO HARRISON TO DE VILLIERS TO PARK CITY IN JOHANNESB RETURN BACK SAME ROUTE.	BETHAL N17 VIA P JOHANNESBURG	KINROSS ALENDRA AND SPRINGS.

		transport Department: Transport Province of KwaZulu-Natal		GAZETTE LGKZNG47-2024-FEB REGION: ALL
1)	Application Nun	nber: APP0166417	2)	Gazette Number: LGKZNG47-2024-FEB
3)	Applicant: S GU ID NO. 63010258 Association: ME		4)	Applicant Address: P.O. BOX 207 MBAZWANA
				3974
5)	Existing Licence ID NO. NOT APP	e Holder: NOT APPLICABLE PLICABLE	6)	Existing Licence Holder Address: NOT APPLICABLE
7)	Type of applicat	ion: ADD AUTHORISATIONS/ROUTES	8)	Operating Licence Number: LGKZN0603000896
9)	Vehicle Type: M	INIBUS	10)	1 X 15 (SEATED) + 0 (STANDING)
11)	Region: UMKHA	NYAKUDE		
12.1	22079A11008Z10	151378 - MBAZWANA TO JOHANNESBURG		
	FROM MBAZWA N2 NORTH VIA F TRICHARDT VIA	PHONGOLA VIA TSHELEJUBA HOSPITAL, VIA MAHAM	BA AND THE EN I VIA GERMISTO	STRAIGHT ONTO R522/58 VIA NKONKONI AND TURN RIGHT ONTO D OF N2/START N17 VIA EMELO PROCEED TO N17 BETHAL VIA N, TAKE COMMERCIAL STREET STRAIGHT AND RIGHT TO NO 1 AND RETURN THE SAME WAY.

		transport Department: Transport Province of KwaZulu-Natal		GAZETTE LGKZNG47-2024-FEB REGION: ALL
1)	Application Nun	nber: APP0165316	2)	Gazette Number: LGKZNG47-2024-FEB
3)	Applicant: S ND ID NO. 79050553 Association: NC	76084	4)	Applicant Address: 616 MOLOI ROAD AREA 24 UMGABABA AMANZMTOTI 4126
5)	Existing Licence ID NO. NOT APP	• Holder: NOT APPLICABLE LICABLE	6)	Existing Licence Holder Address: NOT APPLICABLE
7)	Type of applicat	ion: NEW OPERATING LICENCE	8)	Operating Licence Number: NOTAVAILABLE
9)	Vehicle Type: O	THER	10)	1 X 0 (SEATED)
11)	Region: ETHEK	VENI AND ILEMBE		
12.1	HOUSE NO.616 I THE VEHICLE ST TURN LEFT PAS AT HOUSE NO.51 PROCEED STRA STRAIGHT TURN DRIFT PRIMARY SECOND LOAD FROM UMKOMA. PROCEED STRA SIBHAKADA RO/ MNGANIWAKHE HOUSE NO.722 I LEARNERS AT H PROCEED STRA STRAIGHT TURN AND DROP OFF	S VOLUNTEER & TRAVEL PROCEED STRAIGHT T 22 PROCEED STRAIGHT PICK UP 3 LEARNERS AT 3 J'URN TO SIBHAKADA ROAD PROCEED STRAIG IGHT TURN LEFT TO R197 TILL I REACH NAIDOO I RIGHT TO UMDONI ROAD PROCEED PASS EDU; SCHOOL AND DROP OFF 5 LEARNERS. AS DRIFT PRIMARY SCHOOL MAKE A U-TURN PR IGHT THEN TURN LEFT TO JOIN R197 PROCEED VO PASS ESIZIBENI HIGH SCHOOL PROCEED STRAIGHT AT T PROCEED STRAIGHT PICK UP 4 LEARNERS AT HO OUSE NO.735 TURN RIGHT TO UMTHATHELWAR F IGHT TO JOIN SBU MKHIE DRIVE PROCEED STR 1 19FT M37 PROCEED STRAIGHT TURN RIGHT TO ALL LEARNERS. HOME AND PARK THE VEHICLE WAITING FOR S	REA 24 WITH 4 LEAF O JOIN R197 PROCI T HOUSE NO.510 TU HIT TURN LEFT TO I MEMORIAL PRIMAI ZANE SPAZA PROCI COCEED STRAIGHT. STRRILNT STIGHTY RAIGHT AT THE CRG JUNCTION TURN R OUSE NO.727 PROC OAD PROCEED SI AIGHT TURN LEFT R603 PROCEED SI	RNERS TURN LEFT TO UMTHATHELWA ROAD PROCEED STRAIGHT EED STRAIGHT TO JOIN SIBHAKADA ROAD PICK UP 3 LEARNERS RN RIGHT TO SOBONAKHONA ROAD PICK UP 4 LEARNERS AT 2197 PROCEED STRAIGHT PASS ZSMASSAGE & BEAUTY PARLOUR Y SCHOOL AND DROP OFF 9 LEARNERS U-TURN PROCEED EED TURN RIGHT TO UMDONI ROAD TIIL I REACH UMKOMAAS AT THE CROSS-ROADS TURN RIGHT TO JOIN UNNAMED ROAD TURN LEFT STILL ON R797 PROCEED STRAIGHT TILL I JOIN SSS ROADS TURN RIGHT TO JOIN UMTHATHELWA ROAI PASS IGHT TO JOIN UNNAMED ROAD PROCEED PICK 4 LEARNERS AT EED STRAIGHT TURN RIGHT TO UNNAMED ROAD PICK UP 3 AIGHT PASS SONSIE PROCEED STRAIGHT TURN RIGHT TO R603 YO LINK ROAD PASS LWANA MED AESTHETICS PROCEED TRAIGHT TURN RIGHT TO NOOG TILL I REACH ADAMS COLLEGE E AND I USE THE SAME ROUTE TO DROP OFF ALL LEARNERS AT

		transport Department: Transport Province of KwaZulu-Natal		GAZETTE LGKZNG47-2024-FEB REGION: ALL
1)	Application Nun	nber: APP0166443	2)	Gazette Number: LGKZNG47-2024-FEB
3)	Applicant: ME N ID NO. 52012253 Association: ME		4)	Applicant Address: PO BOX 207 MBAZWANA KWAZULU-NATAL 3974
5)	Existing Licence ID NO. NOT APP	e Holder: NOT APPLICABLE PLICABLE	6)	Existing Licence Holder Address: NOT APPLICABLE
7)	Type of applicat	tion: ADD AUTHORISATIONS/ROUTES	8)	Operating Licence Number: LGKZN0603000710
9)	Vehicle Type: M	INIBUS	10)	1 X 15 (SEATED) + 0 (STANDING)
11)	Region: UMKHA	NYAKUDE		
12.1	MBAZWANA TAX FROM MBAZWAI N2 NORTH VIA F TRICHARDT VIA	PHONGOLA VIA TSHELEJUBA HOSPITAL, VIA MAHAM	BA AND THE EN	STRAIGHT ONTO R522/58 VIA NKONKONI AND TURN RIGHT ONTO D OF N2/START N17 VIA EMELO PROCEED TO N17 BETHAL VIA N, TAKE COMMERCIAL STREET STRAIGHT AND RIGHT TO NO 1 AND RETURN THE SAME WAY.

	transport Department: Transport Province of KwaZulu-Natal		GAZETTE LGKZNG47-2024-FEB REGION: ALL
1)	Application Number: APP0166415	2)	Gazette Number: LGKZNG47-2024-FEB
3)	Applicant: TP FAKUDE ID NO. 6907140510082 Association: MBAZWANA TAXI ASSOCIATION	4)	Applicant Address: PO BOX 207 MBAZWANA
			3974
5)	Existing Licence Holder: NOT APPLICABLE ID NO. NOT APPLICABLE	6)	Existing Licence Holder Address: NOT APPLICABLE
7)	Type of application: ADD AUTHORISATIONS/ROUTES	8)	Operating Licence Number: LGKZN0603000702
9)	Vehicle Type: MINIBUS	10)	1 X 15 (SEATED) + 0 (STANDING)
11)	Region: UMKHANYAKUDE		
12.1	22079A11008Z10151378 - MBAZWANA TO JOHANNESBURG MBAZWANA TAXI ASSOCIATION TO GP RANK, GAUTENG, FROM MBAZWANA TAXI ASSOCIATION TURN LEFT D447 INTO JOZINI, N2 NORTH VIA PHONGOLA VIA TSHELEJUBA HOSPITAL, VIA MAHAME TRICHARDT VIA KING ROASE VIA LESLEY, VIA SPRINGS VIA BENONI WALMARUS STREET AND TURN TO WANDERERS STREET TO THE P/	BA AND THE EN	ID OF N2/START N17 VIA EMELO PROCEED TO N17 BETHAL VIA N, TAKE COMMERCIAL STREET STRAIGHT AND RIGHT TO

		transport Department: Transport Province of KwaZulu-Natal		GAZETTE LGKZNG47-2024-FEB REGION: ALL
1)	Application Nun	nber: APP0170350	2)	Gazette Number: LGKZNG47-2024-FEB
3)			4)	Applicant Address: 22 BLOSE AVENUE NAZARETH PINETOWN 3610 Existing Licence Holder Address:
5)	ID NO. 64122357		6)	22 BLOŠE AVENUE NAZERETH KWAZULU-NATAL
	Tune of employed			3610 Operating Lipping Number LCK7N1503003205
7)		ion: DECEASED TRANSFER	8)	Operating Licence Number: LGKZN1503002295
9) 11)	Vehicle Type: M		10)	1 X 15 (SEATED) + 0 (STANDING)
12.1	2206R72206RK00047680 - NAZARETH TO PINETOWN FROM NAZARETH, INTO WILSON DRIVE, LEFT INTO ACACIA ROAD, INTO MARIAN RIDGE DRIVE, RIGHT INTO CAVERSHAM, LEFT INTO CREAK STREET, INTO VOORTREKKER STREET, RIGHT INTO MARIANHILL ROAD, RIGHT INTO FORRESTER ROAD, LEFT INTO CROMPTON STREET, LEFT INTO DALES AVENUE, INTO PINETOWN RANK IN THE VICINITY OF MOODIE, HILL AND ANDERSON ROAD. 2.1 PINETOWN TO NAZARETH AND ISLAND VIA ASHLEY RETURN ROUTE 1 FROM PINETOWN TAXI RANK, INTO DALES AVENUE, RIGHT INTO CROMPTON STREET, RIGHT INTO FORREST ROAD, LEFT INTO MARIANHILL ROAD, LEFT INTO VOORTREKKER STREET, INTO PROMET SCHOOL AND RETURN ALONG VOORTREKKER STREET, LEFT INTO MARIANHILL ROAD, LEFT INTO RICHMOND ROAD (M1), LEFT INTO SEVENTH AVENUE, RIGHT INTO ADAMS ROAD, RIGHT INTO MARIAN RIDGE DRIVE, LEFT INTO MARIANHILL ROAD, LEFT INTO RICHMOND ROAD (M1), LEFT INTO SEVENTH AVENUE, RIGHT INTO ADAMS ROAD, RIGHT INTO MARIAN RIDGE DRIVE, LEFT INTO MARIAN RIGHT INTO RUDLOFF ROAD, AND PROCEED TO ISLAND. RETURN ROUTE 2 FROM PINETOWN TAXI RANK, INTO DALES AVENUE, RIGHT INTO CROMPTON STREET, INTO CAVERSHAM, RIGHT INTO MARIAN RIDGE DRIVE, LEFT INTO STREICHER PLACE, LEFT INTO PFANNER ROAD, RIGHT INTO SAUTER DRIVE, RIGHT INTO MARIAN RIDGE DRIVE, RIGHT INTO RUDLOFF ROAD, RIGHT NTO STREICHER PLACE, LEFT INTO PFANNER ROAD, RIGHT INTO SAUTER DRIVE, RIGHT INTO JAMES HERBERT ROAD, RIGHT INTO ACACIA ROAD, INTO WILSON ROAD AND PROCEED TO NAZARETH. RETURN ROUTE 3 FROM PINETOWN TAXI RANK, INTO DALES AVENUE, RIGHT INTO CROMPTON STREET, INTO CAVERSHAM, LEFT INTO MINSTON CHURCHILL DRIVE, RIGHT INTO STREICHER PLACE, LEFT INTO JELICO STREET, RIGHT INTO CROMPTON STREET, INTO CAVERSHAM, LEFT INTO WINSTON CHURCHILL DRIVE, RIGHT INTO MERRIFIELD ROAD, LEFT INTO JELICO STREET, RIGHT INTO SRUETER, LIGHT INTO BRENT ROAD, VIA TRAFALGAR CIRCLE, MOSLEY PARK, BACK ALONG BRENT ROAD, INTO MALENHEM ROAD, LEFT INTO STREET, LITT INTO MERRIFIELD ROAD, RIGHT INTO JELHCHEM ROAD, AND PROCEED TO NAZARETH. RETURN ROUTE 3 FROM PINETOWN TAXI RANK, INTO DALES AVENUE, RIGHT INTO CROMPTON S			
12.0	FROM NAZARET INTO CROMPTO INTO SHEPSTOM ALTERNATIVE: L OLD MAIN ROAD	N STREET - RIGHT INTO OLD MAIN ROAD, LEFT INTO I IE ROAD, RIGHT INTO CROMPTON STREET .EFT INTO SHEPSTONE ROAD, RIGHT INTO REGENT S	T INTO LESTEI ESCOM ROAD, TREET, RIGHT	R ROAD, RIGHT INTO MARITZ ROAD, RIGHT INTO CAVERSHAM, RIGHT INTO CHALSEA AVENUE, LEFT INTO REGENT STREET, LEFT INTO CHALSEA AVENUE, LEFT INTO ESCOM ROAD, RIGHT INTO ARITZ ROAD, LEFT INTO LESTER ROAD, RIGHT INTO FRARA DRIVE,
12.4	2206R72206LS00	0047679 - NAZARETH TO DURBAN		
	M13, INTO THE N PINE STREET, A RETURN ROUTE FROM AN APPRO	I3, ALONG THE N3, LEFT INTO AN OFF-RAMP TO BERE ND PROCEED TO THE TAXI RANK ALLOCATED BY THE DVED TAXI RANK, ALONG THE N3, INTO THE M13, LEF	EA ROAD NORT E MUNICIPALIT T INTO AN OFF	ON CHURCHILL DRIVE, RIGHT INTO CAVERSHAM, RIGHT INTO THE TH, ALONG SOLDIER'S WAY, RIGHT INTO PINE STREET, ALONG Y. -RAMP TO M7, LEFT INTO UNDERWOOD ROAD, LEFT INTO EFT INTO WILSON DRIVE, AND PROCEED TO NAZARETH.
12.5	2206R72206R300	0047683 - NAZARETH - MARIANHILL (ST. MARY'S HOSP	ITAL)	
	RIGHT INTO RUE HOSPITAL. RETURN ROUTE FROM ST' MARY	DLOFF ROAD, LEFT INTO HOLZNER ROAD, INTO MARI/ :: 'S HOSPITAL, ALONG ABBOT ROAD, INTO MARIANHILI	ANHILL ROAD,	OAD, LEFT INTO JAMES HERBERT ROAD, LEFT TO SAUTER DRIVE, INTO ABBOT FRANCIS ROAD, AND PROCEED TO ST. MARY'S INTO HOLZNER ROAD, RIGHT INTO RUDLOFF ROAD, LEFT INTO GHT INTO WILSON DRIVE, INTO MKHIZE ROAD, AND PROCEED TO

	transport Department: Transport Province of KwaZulu-Natal		GAZETTE LGKZNG47-2024-FEB REGION: ALL			
1)	Application Number: APP0166577	2)	Gazette Number: LGKZNG47-2024-FEB			
3)	Applicant: JR NXUMALO ID NO. 6604015730081 Association: MBAZWANA TAXI ASSOCIATION	4)	Applicant Address: PO BOX 207 MBAZWANA			
			3974			
5)	Existing Licence Holder: NOT APPLICABLE ID NO. NOT APPLICABLE	6)	Existing Licence Holder Address: NOT APPLICABLE			
7)	Type of application: ADD AUTHORISATIONS/ROUTES	8)	Operating Licence Number: LGKZN0603000671			
9)	Vehicle Type: MINIBUS	10)	1 X 15 (SEATED) + 0 (STANDING)			
11)	Region: UMKHANYAKUDE					
12.1	22079A11008Z10151378 - MBAZWANA TO JOHANNESBURG MBAZWANA TAXI ASSOCIATION TO GP RANK, GAUTENG. FROM MBAZWANA TAXI ASSOCIATION TURN LEFT D447 INTO JOZINI, WE PROCEED STRAIGHT ONTO R522/58 VIA NKONKONI AND TURN RIGHT ONTO N2 NORTH VIA PHONGOLA VIA TSHELEJUBA HOSPITAL, VIA MAHAMBA AND THE END OF N2/START N17 VIA EMELO PROCEED TO N17 BETHAL VIA TRICHARDT VIA KING ROASE VIA LESLEY, VIA SPRINGS VIA BENONI VIA GERMISTON, TAKE COMMERCIAL STREET STRAIGHT AND RIGHT TO WALMARUS STREET AND TURN TO WANDERERS STREET TO THE PARK CITY RANK NO 1 AND RETURN THE SAME WAY.					

		transport		GAZETTE			
2		Department:		LGKZNG47-2024-FEB			
4		Transport		REGION: ALL			
	SAME SAME	Province of KwaZulu-Natal					
1)		nber: APP0170384	2)	Gazette Number: LGKZNG47-2024-FEB			
3)	Applicant: ST NZOYIYA ID NO. 5702065813087 Association: KWA-MASHU TAXI OWNERS ASSOCIATION		4)	Applicant Address: 7 UPTON PLACE WOODLANDS DURBAN 4004			
5)	Existing Licence ID NO. 32041001	e Holder: I NZOYIYA I26080	6)	Existing Licence Holder Address: H752 NYALA ROAD KWAMASHU 4360			
7)	Type of applicat LICENCE	ion: DECEASED TRANSFER AND NEW OPERATING	8)	Operating Licence Number: LGKZN1403001383			
9)	Vehicle Type: M		10)	1 X 9-16 (SEATED) + 0 (STANDING)			
11)	Region: GREAT						
12.1							
	EN ROUTE.	HU TAXI RANK TO POINTS WITHIN THE PROVINCE OF KWAZ	ULU-NA	TAL ONLY. NO PICKING UP OR SETTING DOWN OF PASSENGERS			
12.2	2206UW21004R0	00048158 - KWA-MASHU TOWNSHIP TO DURBAN					
	FROM KWA-MASHU TAXI RANK, INTO MALANDELA ROAD, INTO INANDA ROAD, INTO INANDA HIGHWAY, RIGHT INTO N2, INTO WESTERN FREEWAY (N3) ALONG THE WESTERN FREEWAY (N3), LEFT INTO BEREA ROAD NORTH, INTO OLD DUTCH ROAD, ALICE STREET, RIGHT INTO GREY STREET, LEFT INTO COMMERCIAL, LEFT INTO FIELD STREET TO SOLDIER'S WAY TAXI RANK.						
	FROM COMMERCIAL ROAD, TURN RIGHT INTO GARDNER STREET, RIGHT INTO PINE STREET TO WESTERN FREEWAY.						
	FROM SOLDIER'S WAY TAXI RANK, TO FIELD STREET, LEFT INTO LEOPOLD STREET, TO CANNONGATE ROAD, INTO WESTERN FREEWAY (N3), INTO N2, INANDA ROAD OFF-RAMP, INANDA HIGHWAY, MALANDELA ROAD.						
12.3	2206UW2206UD00048176 - KWA-MASHU TOWNSHIP TO KWA-MASHU L & M						
	FROM KWA-MASHU TO CROSSROADS.						
	KWA-MASHU TAXI RANK TO CROSSROAD VIA MALANDELA ROAD, LEFT INTO BHEJANE ROAD, RIGHT INTO HLOBANE ROAD, LEFT INTO NDLONDLO ROAD, LEFT INTO LUTHULI ROAD, RIGHT INTO ZULU ROAD, LEFT INTO NTOMBELA ROAD INTO MALANDELA ROAD (CROSSROAD TAXI RANK).						
	10.2 FROM KWA-MASHU TO M SECTION (NHLUNGWANE).						
	FROM KWA-MASHU TAXI RANK VIA MALANDELA ROAD LEFT INTO BHEJANE ROAD, LEFT INTO NYALA ROAD LEFT INTO MPUKANE ROAD, RIGHT INTO NYALA ROAD, LEFT INTO BUNGEZI ROAD, RIGHT INTO NTUZUMA ACCESS ROAD, RIGHT INTO M25, INTO BESTER TAXI RANK AND RETURN ALONG THE SAME ROUTE.						
	10.3 FROM KWA-MASHU TO BESTER						
	FROM KWA-MASHU TAXI RANK TO BESTER VIA MALANDELA ROAD, INTO BHEJANE ROAD, LEFT INTO SIBISI ROAD, RIGHT INTO NYALA ROAD, RIGHT INTO BUNGEZI ROAD, RIGHT INTO NTUZUMA ACESS ROAD, TO BESTER RANK AND RETURN ALONG THE SAME ROUTE.						
	10.4 FROM KWA-MASHU TO L SECTION						
	KWA-MASHU TAXI RANK INTO MALANDELA ROAD, INTO BHEJANE ROAD, LEFT INTO NYALA ROAD, INTO MBONDWE ROAD,RIGHT INTO INGCEBO DRIVE, LEFT INTO IMBONDWE ROAD, LEFT INTO PHITHI ROAD,DIRECT AND RETURN.						
	10.5 FROM KWA-MASHU TAXI RANK TO N SECTION.						
	FROM KWA-MASHU TAXI RANK INTO MALANDELA ROAD, INTO BHEJANE ROAD, LEFT INTO NYALA ROAD, INTO UNDIYAZANA DRIVE, LEFT INTO MBONDWE ROAD, LEFT INTO EGUGWINI STREET, LEFT INTO UMATHINTA DRIVE, LEFT INTO IBOHLOLOLO DRIVE, AND RETURN ALONG THE SAME ROUTE.						
	10.6 KWA-MASHU TAXI RANK TO K & J.						
	FROM KWA-MASHU TAXI RANK INTO MALANDELA ROAD, RIGHT INTO MKHIWANE ROAD, LEFT INTO MCAKA ROAD, RIGHT INTO MPANGELE ROAD, LEFT INTO PHOTHWE ROAD, LEFT INTO QOPHAMUTHI ROAD, LEFT INTO SAGWACA ROAD, RIGHT INTO NKONJANE ROAD LEFT INTO MALANDELA ROAD, AND RETURN TO THE RANK.						
12.4	2206UW2206UJ0	2206UW2206UJ00048174 - KWA-MASHU TO KWA-MASHU B D					
	FROM KWA-MASHU B RANK TO KWA-MASHU TAXI RANK (UMSUNDUZI ROAD) INTO AMANZIMTOTI ROAD, UBUBANE ROAD, LEFT INTO ISIHLABELELO ROAD, LEFT INTO SIKHINDI ROAD, LEFT INTO GIYA ROAD, RIGHT INTO PHEPHELO ROAD, RIGHT INTO MQHINO ROAD, RIGHT INTO THABATHA ROAD, RIGHT INTO SIKHINDI ROAD AND BACK TO ISIHLABELELO ROAD, VIA UMBANDO ROAD, INTO SIGWEGWE ROAD, INTO UMSUNDUZI ROAD TO KWA-MASHU TAXI RANK (UMSUNDUZI RANK) AND BACK WITH THE SAME ROUTE TO C,B & D.						



transport Department:

Province of KwaZulu-Natal

GAZETTE LGKZNG47-2024-FEB

REGION: ALL

12.5 2206UW2206UW00049427 - CONDITIONS:

1. PASSENGERS MAY BE PICKED UP AND IOR SET DOWN ONLY AT DESIGNATED TAXI RANKS OR TAXI STOPS, WHICH SHALL EXCLUDE BUS STOPS. 2. ENTRY OR RANKING ON PRIVATE PROPERTY IS NOT PERMITED WITHOUT THE WRITTEN PERMISSION OF THE LANDLORD, A COPY OF WHICH MUST BE SUPPLIED TO THE BOARD. 3. WITHOUT HAVING ENTERED INTO AN AGREEMENT WITH OTHER OPERATORS ON A COMMON ROUTE AS CONTEMPLATED BY SECTION 88(2)(B)OF

WITHOUT HAVING ENTERED INTO AN AGREEMENT WITH OTHER OPERATORS ON A COMMON ROUTE AS CONTEMPLATED BY SECTION 88(2)(B)OF ACT 22 OF 2000, THE PICKING UP OR SETTING DOWN OF PASSENGERS ON SUCH ROUTE IS NOT PERMITTED. A COPY OF SUCH AGREEMENT MUST BE SUPPLIED TO THE BOARD.
 A RANKS, WHETHER ON-STREET OR OFF-STREET, ONLY THE TAXIS THAT CAN BE ACCOMODATED IN THE DEMARCATED AREA MAY OCCUPY THE RANK. EXCESS VEHICLES MUST HOLD ELSEWHERE.
 RANK PERMITS OR LETTERS OF AUTHORITY MUST BE PRODUCED IN RESPECT OF ALL RANKS IN MUNICIPAL AREA, IN PARTICULAR MAJOR TOWNS AND CITIES AND IN PARTICULAR INTER-PROVINCIAL DESTINATIONS.
 THE ALLOCATION OF ANY ROUTE OR PORTION OF A ROUTE IS SUBJECT TO THE CONDITION THAT IT HAS BEEN APPROVED AND ALLOCATED IN GOOD FAITH AND THAT SUCH ROUTE WILL BE INVALID SHOULD IT TRANSPIRE THAT THE ROUTE OR PORTION THEREOF WILL, OR HAS CAUSED CONFLICT DUE TO IT HAVING BEEN APPROVED BASED ON INCORRECT OR FALSE INFORMATION SUPPLIED TO THE BOARD OR AS A RESULT OF AN ERRORS. IN SUCH INSTANCE THE OPERATING LICENCE MUST BE RETURNED TO THE BOARD FOR CORRECTION.
 THE VEHICLE MUST BE COVERED BY MOTOR VEHICLE INSURANCE AS WELL AS PERSONAL LIABILITY INSURANCE.

5		transport		GAZETTE			
Z	ALL	Transport Province of KwaZulu-Natal		REGION: ALL			
1)	Application Nur	nber: APP0170385	2)	Gazette Number: LGKZNG47-2024-FEB			
3)	Applicant: ST N ID NO. 57020658 Association: KV		4)	Applicant Address: 7 UPTON PLACE WOODLANDS DURBAN 4004			
5)	Existing Licence ID NO. 3204100 ⁻	e Holder: I NZOYIYA 126080	6)	Existing Licence Holder Address: H752 NYALA ROAD KWAMASHU 4360			
7)	Type of applicat LICENCE	tion: DECEASED TRANSFER AND NEW OPERATING	8)	Operating Licence Number: LGKZN1403001781			
9) 11)	Vehicle Type: M Region: GREAT		10)	1 X 9-16 (SEATED) + 0 (STANDING)			
12.1	2206UW2206LS0	00048191 - CHARTER SERVICE					
	FROM KWAMAS EN ROUTE.	HU TAXI RANK TO POINTS WITHIN THE PROVINCE OF KWAZ	ULU-NA	TAL ONLY. NO PICKING UP OR SETTING DOWN OF PASSENGERS			
12.2	2206UB21004R0	0048164 - FROM KWAMASHU SECTIONS C,D,& B,K & J AND L	& M TO	DURBAN			
	2.1 C, D & B:						
	ROAD, INTO INA		(N3) ALC	AMANZIMTOTI ROAD, LEFT INTO MALANDELA ROAD, INTO INANDA NG WESTERN FREEWAY (N3), LEFT TO BEREA ROAD NORTH, OLD ., LEFT INTO FIELD TO SOLDIER'S WAY TAXI RANK.			
	ALTERNATIVEL	<i>(</i> .					
	FROM COMMER	CIAL ROAD, RIGHT GARDNER STREET, RIGHT INTO PINE ST		ITO WESTERN FREEWAY.			
	ALTERNATIVEL	<i>(</i> .					
	MALANDELA RC	AD, M25, N2, INTO WESTERN FREEWAY (N3).					
	2.2 K & J						
	NKONJANE ROAD, LEFT INTO SIGWACA ROAD, RIGHT INTO PHOTHWE ROAD, RIGHT INTO MPANGELE ROAD, LEFT INTO MCAKA ROAD, LEFT INTO MKHIWANE ROAD, RIGHT INTO NYALA ROAD, INTO UNDLONDLO ROAD, RIGHT INTO MALANDELA ROAD, INANDA ROAD, INTO INDANDA HIGHWAY, RIGHT INTO N2 INTO WESTERN FREEWAY (N3) EAST BOUND, ALONG VOWESTERN FREEWAY (N3), LEFT TO BEREA ROAD NORTH,INTO OLD DUTCH ROAD, ALICE STREET, RIGHT INTO GREY STREET, LEFT INTO COMMERCIAL, LEFT INTO FILD, TO SOLDIER'S WAY TAXI RANK.						
	ALTERNATIVELY						
	FROM COMMERCIAL ROAD, RIGHT INTO GARDNER STREET, RIGHT INTO PINE STREET TO WESTERN FREEWAY.						
	ALTERNATIVELY.						
	MALANDELA RC	AD, M25, N2, INTO WESTERN FREEWAY (N3).					
	2.3. L & M:						
	BHEJANE ROAD, RIGHT INTO HLOBANE ROAD, LEFT INTO LUTHULI ROAD, RIGHT INTO ZULU ROAD, LEFT INTO NTOMBELA ROAD, RIGHT INTO MALANDELA ROAD, INTO INANDA ROAD, INTO INANDA HIGHWAY, RIGHT INTO N2 WESTERN FREEWAY (N3) EAST BOUND, ALONG TO WESTERN FREEWAY (N3), LEFT TO BEREA ROAD, INTO OLD DUTCH ROAD, ALICE STREET, RIGHT INTO GREY STREET, LEFT INTO COMMERCIAL, LEFT INTO FIELD STREET, TO SOLDIER'S WAY TAXI RANK.						
	ALTERNATIVEL	<i>ſ</i> .					
	FROM COMMER	CIAL ROAD, RIGHT INTO GARDNER STREET, RIGHT INTO PI	NE STRE	EET TO WESTERN FREEWAY.			
	ALTERNATIVEL	<i>ſ</i> .					
	MALANDELA RC	AD, M25, N2, INTO WESTERN FREEWAY (N3).					
	ALTERNATIVEL	(.					
	MAKHATHINI RC WESTERN FREE	DAD, LEFT INTO MLANGENI ROAD, LEFT INTO NTOMBELA RO	AD INT(3), LEFT	D, RIGHT INTO SIBISI ROAD, INTO MKHWANAZI ROAD, LEFT INTO D INANDA ROAD, INTOINANDA HIGHWAY, RIGHT INTO N2 INTO TO BEREA ROAD NORTH, INTO OLD DUTCH ROAD, ALICE STREET, D SOLDIER'S WAY TAXI RANK.			
	ALTERNATIVEL	<i>ι</i> .					
	FROM COMMER	CIAL ROAD, RIGHT INTO GARDNER STREET, RIGHT INTO PI	NE STRI	EET TO WESTERN FREEWAY.			
	ALTERNATIVEL	<i>ι</i> .					
	MALANDELA RC	AD, M25, N2 INTO WESTERN FREEWAY (N3).					

		transport Department: Transport Province of KwaZulu-Nata	GAZETTE LGKZNG47-2024-FEB REGION: ALL
12.3	FROM KWA-MAS ALONG THE WE INTO COMMERC FROM COMMER FROM SOLDIER	STERN FREEWAY (N3), LEFT INTO BE CIAL, LEFT INTO FIELD STREET TO SO CIAL ROAD, TURN RIGHT INTO GARDI	AD, INTO INANDA ROAD, INTO INANDA HIGHWAY, RIGHT INTO N2, INTO WESTERN FREEWAY (N3) REA ROAD NORTH, INTO OLD DUTCH ROAD, ALICE STREET, RIGHT INTO GREY STREET, LEFT LDIER'S WAY TAXI RANK. NER STREET, RIGHT INTO PINE STREET TO WESTERN FREEWAY. T, LEFT INTO LEOPOLD STREET, TO CANNONGATE ROAD, INTO WESTERN FREEWAY (N3), INTO
12.4	1. PASSENGER: 2. ENTRY OR RESUPPLIED T 3. WITHOUT HA ACT 22 OF 2000 BE SUPPLIED T 4. A RANKS, WH RANK. EXCESS 5. RANK PERMIT AND CITIES ANIC 6. THE ALLOCA' GOOD FAITH AN CONFLICT DUE ERRORS. IN SU	NNKING ON PRIVATE PROPERTY IS NO THE BOARD. VING ENTERED INTO AN AGREEMENT THE PICKING UP OR SETTING DOWN D THE BOARD. IETHER ON-STREET OR OFF-STREET, VEHICLES MUST HOLD ELSEWHERE. IS OR LETTERS OF AUTHORITY MUST D IN PARTICULAR INTER-PROVINCIAL ION OF ANY ROUTE OR PORTION OF ID THAT SUCH ROUTE WILL BE INVAL TO IT HAVING BEEN APPROVED BASE CH INSTANCE THE OPERATING LICEN	WW ONLY AT DESIGNATED TAXI RANKS OR TAXI STOPS, WHICH SHALL EXCLUDE BUS STOPS. DY PERMITED WITHOUT THE WRITTEN PERMISSION OF THE LANDLORD, A COPY OF WHICH MUST WITH OTHER OPERATORS ON A COMMON ROUTE AS CONTEMPLATED BY SECTION 88(2)(B)OF OF PASSENGERS ON SUCH ROUTE IS NOT PERMITTED. A COPY OF SUCH AGREEMENT MUST ONLY THE TAXIS THAT CAN BE ACCOMODATED IN THE DEMARCATED AREA MAY OCCUPY THE BE PRODUCED IN RESPECT OF ALL RANKS IN MUNICIPAL AREA, IN PARTICULAR MAJOR TOWNS DESTINATIONS. A ROUTE IS SUBJECT TO THE CONDITION THAT IT HAS BEEN APPROVED AND ALLOCATED IN ID SHOULDI IT TRANSPIRE THAT THE ROUTE OR PORTION THEREOF WILL, OR HAS CAUSED DO IN INCORRECT OR FALSE INFORMATION SUPPLIED TO THE BOARD OR AS A RESULT OF AN CE MUST BE RETURNED TO THE BOARD FOR CORRECTION. CLE INSURANCE AS WELL AS PERSONAL LIABILITY INSURANCE.

	transport Department: Transport Province of KwaZulu-Natal		GAZETTE LGKZNG47-2024-FEB REGION: ALL
1)	Application Number: APP0170407	2)	Gazette Number: LGKZNG47-2024-FEB
3)	Applicant: SEHLASENYUKA INVESTMENTS ID NO. 2018/597062/07 Association: UMLAZI NORTH TAXI OWNERS ASSOCIATION	4)	Applicant Address: 20 PIGEON DRIVE YELLOWWOOD PARK 4004
5)	Existing Licence Holder: NOT APPLICABLE ID NO. NOT APPLICABLE	6)	Existing Licence Holder Address: NOT APPLICABLE
7)	Type of application: NEW OPERATING LICENCE	8)	Operating Licence Number: LGKZN1203000754
9)	Vehicle Type: MINIBUS	10)	1 X 15 (SEATED) + 0 (STANDING)
11)	Region: NINGIZMU 2		
12.1	2202IR2001A900048880 - UMLAZI - UMLAZI TAXI RANK FROM APPROVED TAXI RANK UMLAZI STATION NORTH SIDE ALON MDAKANE ROAD BECOMING ROAD R1902, PICK AND 'DROP, TURN LEFT TO APPROVED TAXI RANK AT ALEXANDRA ROAD, LEFT INTO ROAD AND PROCEED TO UMLAZI TAXI RANK ALONG THE SAME RC	LEFT INTO PRINO CHURCH LANE, 1	CE MCWAYIZENI AND TURN LEFT INTO ISIPINGO OLD MAIN ROAD
12.2	2202IR2202IR00048885 - CHARTER SERVICE FROM UMLAZI NORTH TAXI RANK TO POINTS WITHIN THE PROVING	CE OF KWAZULU	NATAL AND RETURN. (NB ONLY FOR INDEFINITE PERMITS / OL)
12.3	2202IR2202IR00048886 - CONDITIONS 1. ALL PASSENGERS WILL BE SUCH PURPOSES2. NO PICK UP OF PASSENGERS WILL BE ASSOCIATION SAVE PASSENGERS WHO ARE BEING CONVEYED D IS NOT PERMITTED WITHOUT THE WRITTEN PERMISSION OF THEI HAVING ENTERED INTO AN AGREEMENT WITH OTHER OPERATOR THE PICKING UP OR SETTING DOWN OF PASSENGERS ON SUCH F THE BOARD.5. AT RANKS, WHETHER ON STREET OR OFF STREET, OCCUPY THE RANK. EXCESS VEHICLES MUST HOLD ELSEWHERE. ROUTE 5 ALONG THE WESTERN FREEWAY (N3) AND THE MIS EITH 2202IR239IVY00048878 - UMLAZI TO QUEEN STREET	TED IN AREAS WH IRECTLY TO THE LANDLORD, A CO S ON A COMMON ROUTE IS NOT PE ONLY THE TAXIS 6. NO PICKING UI	STARTING POINT3. ENTRY OR RANKING ON PRIVATE PROPERTY PY OF WHICH MUST BE SUPPLIED TO THE BOARD.4. WITHOUT ROUTE AS CONTEMPLATED SECTION 88(2(B) OF ACT 22 OF 2000, RMITTED. A COPY OF SUCH AGREEMENT MUST BE SUPPLIED TO STHAT CAN BE ACCOMMODATED IN THE DEMARCATED AREA MAY
12.4	FROM APPROVED TAXI RANK UMLAZI STATION NORTH SIDE INTO KING DINGANE, LEFT INTO SIBUSISO MDAKANE ROAD R1902 PICK MSHIYENI MEMORIAL HOSPITAL, BACK TO MANGOSUTHU HIGHWA WARWICK AVENUE, TURN RIGHT TO WEST STREET DROP PASSEN STREET, RIGHT INTO SHEPSTONE STREET, LEFT INTO PINE STREET PROCEED TO QUEEN STREET RANK. OR	N' DROP LEFT IN N, LEFT INTO R10 GERS ALONG WI	ITO MANGOSUTHU HIGH WAY PICK 'N DROP LEFT INTO PRINCE 02, RIGHT INTO M4, LEFT INTO MOORE ROAD RIGHT INTO EST STREET RIGHT INTO POINT ROAD RIGHT INTO FISHER
	FROM QUEEN STREET, RIGHT INTO RUSSELL STREET, LEFT INTO THE ENGLISH MARKET, AND PROCEED TO THE TAXI RANK.	LEOPOLD STREE	T, LEFT INTO MARKET ROAD, INTO THE SERVICE ROAD BEHIND
	RETURN		
	FROM QUEEN STREET TAXI RANK, RIGHT INTO RUSSELL STREET, LEFT INTO MOORE ROAD, INTO INKOSI ALBERT LUTHULI FREEWAY	Y (M4), AND PROC	CEED TO UMLAZI ALONG THE FORWARD ROUTE IN REVERSE.
	FROM WARWICK AVENUE TAXI RANK, LEFT INTO WEST STREET, R LUTHULI FREEWAY (M4), AND PROCEED TO UMLAZI ALONG THE FO THE INWARD JOURNEY AND NO DROPPING OFF ON THE OUTWAR	ORWARD ROUTE	
12.5	2202IR239QA300048879 - UMLAZI- DALTON ROAD (INANDA NU).		
	FROM APPROVED TAXI RANK UMLAZI STATION NORTH SIDE SOKE INTO SIBUSISO MDAKANE ROAD BECOMING ROAD R1902, PICK 'N SARNIA ROAD PASS ROSSBURGH, RIGHT TURN UMBILO ROAD RIG STOP IN DALTON ROAD. RETURN. FROM DALTON ROAD, TURN RIGHT INTO WILLIAMS ROAD, INTO SY RIGHT INTO SOUTH COAST ROAD, INTO MANGOSUTHU HIGHWAY I FORWARD ROUTE IN REVERSE TO UMLAZI TAXI RANK AT UMLAZI S	DROP, JOINING S SHT TURN GALE S (DNEY ROAD, INT (M30), RIGHT INT(OUTH COAST ROAD, EDWIN SWALES VC DRIVE, M7 RIGHT INTO STREET TURN RIGHT INTO DALTON ROAD TO APPROVED TAXI O SARNIA, UMBILO ROAD, INTO EDWIN SWALES VC DRIVE (M7), D ROAD 1902 INTO SIBUSISO MDAKANE AND PROCEED AS PER
12.6	2202IR239BKG00048881 - UMLAZI - R102 DURBAN INT. M30 UMLAZI FROM APPROVED TAXI RANK UMLAZI STATION NORTH SIDE SOKE BACK INTO KING DINGANE LEFT INTO SIBUSISO MDAKANE ROAD B TURN LEFT INTO ISIPINGO OLD MAIN ROAD, TURN RIGHT INTO RA AREA, PICK - UP AND SET DOWN AND RETURN TO UMLAZI NORTH	SIMBONE ROAD BECOMING ROAD NA ROAD, TURN I	TURN LEFT KING DINGANE, BORABORA ROAD TURN AROUND R1902 PICK 'N DROP, TURN LEFT INTO PRINCE MCWAHYENZI AND RIGHT INTO R102 TURN LEFT INTO PROSPECTION INDUSTRIAL
12.7	2202IR2395FB00048882 - UMLAZI - SWANFIELD ROAD (ASHLEY).		
	FROM APPROVED TAXI RANK UMLAZI STATION NORTH SIDE SOKE DINGANE LEFT SIBUSISO MDAKANE ROAD BECOMING ROAD R190; MSHIYENI MEMORIAL HOSPITAL TURN LEFT TO R102 UMBILO ROA TURN LEFT INTO MI'S AND TURN LEFT INTO RICHMOND ROAD, TUP INTO ALEXANDRA ROAD TO APPROVED TAXI STOP IN SWANFIELD RANK IN REVERSE.	2 PICK 'N DROP T D, BEREA ROAD RN RIGHT INTO A	URN LEFT MANGOSUTHU HIGHWAY PICK 'N DROP PRINCE AND PROCEED INTO AND ALONG THE WESTERN FREEWAY (N3)

	transport Department: Transport Province of KwaZulu-Natal		GAZETTE LGKZNG47-2024-FEB REGION: ALL
1)	Application Number: APP0169866	2)	Gazette Number: LGKZNG47-2024-FEB
3)	Applicant: TW SHONGWE ID NO. 7901095504082 Association: NOT AVAILABLE	4)	Applicant Address: F546 SECTION 6 MADADENI 2951
5)	Existing Licence Holder: NOT APPLICABLE ID NO. NOT APPLICABLE	6)	Existing Licence Holder Address: NOT APPLICABLE
7)	Type of application: NEW OPERATING LICENCE	8)	Operating Licence Number: NOTAVAILABLE
9)	Vehicle Type: MINIBUS	10)	1 X 14 (SEATED) + 0 (STANDING)
11)	Region: AMAJUBA		
12.1	KZPRERC2960837 - SCHOLAR AND THEIR PERSONAL EFFECTS: HOUSE F546 SECTION 6 MADADENI TO HOPE HIGH SCHOOL STARTING AT HOUSE F546 SECTION 6 MADADENI WITH 2 LEARNERS, D LEARNERS, DRIVE STRAIGHT TURN LEFT ON LOCAL STREET TO HOUSE RIGHT TO LOCAL STREET DRIVE STRAIGHT TO MAIN ROAD AND DRIVE SECTION, DRIVE STRAIGHT TURN LEFT ON LOCAL STREET TO HOUSE RIGHT TO HOUSE P 1501 SECTION 7 MADADENI TO PICK UP 1 LEARNER TO PICK UP 1 LEARNER, DRIVE STRAIGHT TURN LEFT ON JOIN MA3 ROAD DRI MADADENI, DRIVE STRAIGHT TURN LEFT AND DRIVE STRAIGHT LEARNER, DRIVE STRAIGHT AND TURN LEFT AND DRIVE STRAIGHT LEARNER, DRIVE STRAIGHT AND TURN LEFT AND DRIVE STRAIGHT STRAIGHT ON LOCAL STREET AND TURN LEFT NO JOIN MA3 ROAD DRI MADADENI, DRIVE STRAIGHT AND TURN LEFT NO LOCAL STREET TO HOUSE LEFT TO LOCAL TO HOUSE E 2150 SECTION 5 MADADENI IO PICK UP 1 STRAIGHT TO HOUSE E 2060 MADADENI TO PICK UP 1 LEARNER, DRIVE AVENUE DRIVE STRAIGHT AND TURN LEFT ON JBM HERTZOG AVENUE DROP OFF 8 LEARNERS, DRIVE STRAIGHT AND TURN LEFT ON JBM HERTZOG AVENUE DROP OFF 8 LEARNERS, DRIVE STRAIGHT AND TURN RIGHT ON H J VA TO HLOPE HIGH SCHOOL TO DROP OFF 6 LEARNERS AT THE DROPPING IN THE AFTERNOON USE THE SAME ROUTE IN REVERSE PICK-UP LEAR	E F248 SECT STRAIGHT & P1607 SECTI R, DRIVE STF ET TO HOUS VE STRAIGH HEN TURN R E3720 SECT LEARNER, DI E STRAIGHT STRAIGHT A AND TURN 1 N ECK DR ST 3 ZONE.	ION 6 MADADENI PICK UP 1 LEARNER, DRIVE STRAIGHT TURN ND TURN RIGHT THEN TURN LEFT DRIVE STRAIGHT TO P ON 7 MADADENI PICK UP 1 LEARNER, DRIVE STRAIGHT AND TURN RAIGHT AND TURN RIGHT TO HOUSE P 1509 SECTION 7 MADADENI E P 1400 SECTION 7 MADADENI PICK UP 2 LEARNERS, DRIVE T AND TURN RIGHT LOCAL STREET AND TURN LEFT E SECTION 5 IGHT TO HOUSE E 3851 SECTION 5 MADADENI TO PICK UP 1 ION 5 MADADENI PICK UP 1 LEARNER, DRIVE STRAIGHT TURN RIVE STRAIGHT AND TURN LEFT TO LOCAL STREET DRIVE DN ALLEN STREET AND RIGHT TO HARDWICK STREET AND RIGHT ND LEFT ON FW BEYERS AVENUE AND TURN RIGHT TO DF MALAN FO THE DROPPING ZONE AT PANORAMA COMBINED SCHOOL TO RREET AND TURN LEFT ON TUGELA AVENUE AND DRIVE STRAIGHT

		transport Department: Transport Province of KwaZulu-Natal		GAZETTE LGKZNG47-2024-FEB REGION: ALL
1)	Application Nur	nber: APP0169868	2)	Gazette Number: LGKZNG47-2024-FEB
3)	Applicant: BI SE ID NO. 82051800 Association: NO	664085	4)	Applicant Address: HOUSE NO: 9917 IKHWEZI VALLEY SECTION 1 MADADENI 2951
5)	Existing Licenc ID NO. NOT APF	e Holder: NOT APPLICABLE PLICABLE	6)	Existing Licence Holder Address: NOT APPLICABLE
7)	Type of application	tion: NEW OPERATING LICENCE	8)	Operating Licence Number: NOTAVAILABLE
9)	Vehicle Type: M	INIBUS	10)	1 X 12 (SEATED) + 0 (STANDING)
11)	Region: AMAJU	BA		
12.1	HOUSE A9917 II STARTING FROI DRIVE STRAIGH PICK UP 1 LEAR 2 LEARNERS, D LEFT D SECTION TO PICK UP 3 LE TURN RIGHT TO SECTION 4 MAD TURN RIGHT TO SETS OF ROBO YORK ROAD AN STRAIGHT AND S.E VAWDA AND	T AND TURN RIGHT THEN TURN LEFT DRIVE STRA NER, DRIVE STRAIGHT AND TURN LEFT AND DRIV RIVE STRAIGHT ON LOCAL STREET AND TURN LEFT A 4 MADADENI, DRIVE STRAIGHT AND TURN RIGHT TO 1 ARNERS, DRIVE STRAIGHT AND TURN RIGHT TO 1 HOUSE D7029 SECTION 4 MADADENI TO PICK UP ADENI PICK UP 2 LEARNERS, DRIVE STRAIGHT TU I THE ROBOT TO JOIN ALBERT WESSEL ROAD TO T AND TURN RIGHT TO JOIN ALLEN STREET, DRIVE D DRIVE STRAIGHT AND TURN RIGHT TO SUTHER TURN LEFT TO BIRD STREET AND DRIVE STRAIGH D DROP OFF 4 LEARNERS, DRIVE BACK STRAIGHT VE STRAIGHT AND TURN LEFT ON TUGELA AVENU.	VE STRAIGHT TURI VIGHT TO R SECTIG E STRAIGHT THEN AND DRIVE STRAIGHT HOUSE D5100 SEC 3 LEARNERS, DRI' RIN LEFT ON LOCA NEWCASTLE TOW E STRAIGHT AND F LANDS STREET AN IT THEN TURN RENT AND IT THEN TURN VIGU JOIN A	N RIGHT TO LOCAL STREET DRIVE STRAIGHT TO MAIN ROAD AND ON 7, DRIVE STRAIGHT TO HOUSE R81 SECTION 7 MADADENI TO I TURN RIGHT TO HOUSE R 956 SECTION 7 MADADENI TO PICK UP DAD DRIVE STRAIGHT AND TURN RIGHT LOCAL STREET AND TURN GHT THEN TURN RIGHT TO HOUSE D5399 SECTION 4 MADADENI TION 4 MADADENITO PICK UP 1 LEARNER, DRIVE STRAIGHT AND VE STRAIGHT TURN LEFT ON LOCAL STREET TO HOUSE D5280 AL STREET TURN RIGHT TO JOIN MAL ROAD AND DRIVE STRAIGHT N, DRIVE STRAIGHT AND CROSS N1, DRIVE STRAIGHT PASS 2 PASS NEWCASTLE SAPS DRIVE STRAIGHT AND TURN LEFT TO ND DRIVE STRAIGHT TURN LEFT TO KIRKLAND STREET AND DRIVE HT TO OLYMPIC STREET DRIVE STRAIGHT O DROPPING ZONE AT LLEN STREET DRIVE STRAIGHT AND TURN LEFT TO H J VAN ECK TO NTHE LEFT IS HOPE HIGH SCHOOL DROPPING ZONE AND

IN THE AFTERNOON USE THE SAME ROUTE IN REVERSE TO PICK UP LEARNERS AT THE SCHOOL GATES AND DROP LEARNERS AT THEIR HOMES.

	transport Department: Transport Province of KwaZulu-Natal		GAZETTE LGKZNG47-2024-FEB REGION: ALL
1)	Application Number: APP0170129	2)	Gazette Number: LGKZNG47-2024-FEB
3)	Applicant: EBO DLAMINI ID NO. 6402280698087 Association: NOT AVAILABLE	4)	Applicant Address: P.OBOX 23 BLOODRIVER 3102
5)	Existing Licence Holder: NOT APPLICABLE ID NO. NOT APPLICABLE	6)	Existing Licence Holder Address: NOT APPLICABLE
7)	Type of application: NEW OPERATING LICENCE	8)	Operating Licence Number: NOTAVAILABLE
9)	Vehicle Type: OTHER	10)	1 X 0 (SEATED)
11)	Region: UTHUKELA		
12.1	KZPRERC2960592 - SCHOLARS AND THEIR PERSONAL EFFECTS: HOUSE NO.561248 NCOME, NKANDE AREA TO NTSHANGASE PRIMA STARTING POINT IS HOUSE NO.561248 NCOME, NKANDE AREA AT 0 KOKOKO, NCOME GRAVEL ROAD TOWARDS R34 ROAD PROCEED S PROCEED STRAIGHT AND STOP AT HOUSE NO.561193 TO PICK UP 6 AND STOP AT HOUSE NO.2725 TO PICK UP 6 LEARNERS AT 07:50AM LEFT TO DROP OFF AT 06:55AM. THE VEHICLE IS STATIONED AT NT VISA VESA.	6:30AM MY HOM TRAIGHT AND S LEARNERS AT PROCEED STR	TOP AT HOUSE NO.561253 TO PICK UP 4 LEARNERS AT 06:35AM 06:40AM PROCEED STRAIGHT TO JOIN R34 ROAD GO STRAIGHT AIGHT AND STOP AT NTSHANGASE PRIMARY SCHOOL ON THE

		transport Department: Transport Province of KwaZulu-Natal		GAZETTE LGKZNG47-2024-FEB REGION: ALL
1)	Application Nur	nber: APP0170140	2)	Gazette Number: LGKZNG47-2024-FEB
3)	Applicant: NPP ID NO. 8712100 Association: NO	538081	4)	Applicant Address: P.O. BOX 1432 VRYHEID 3100
5)	Existing Licenc ID NO. NOT APP	e Holder: NOT APPLICABLE PLICABLE	6)	Existing Licence Holder Address: NOT APPLICABLE
7)	Type of application	tion: NEW OPERATING LICENCE	8)	Operating Licence Number: NOTAVAILABLE
9)	Vehicle Type: O	THER	10)	1 X 0 (SEATED)
11)	Region: UTHUK	ELA		
12.1	HOUSE NO.2315 STARTING POIN CONTINUE STR. SECOND GRAVI PICK UP 4 LEAR HOUSE NO.1011 AND TURN LEFT GRAVEL ROAD TURN RIGHT TC 06:35AM, PROCI 6:38. MAKE A U-	AIGHT AND TURN RIGHT TO JOIN R34 TO BLOODRI EL ROAD AT LAYMAN AREA, CONTINUE STRAIGHT INERS AT HOUSE NO. 10165 AT 5:45AM PROCEED S 18 AT 5:52AM PROCEED STRAIGHT TO PICK UP 2 LE 17 O JON R33 TO BLOODRIVER CONTINUE STRAIG TO NDLANGAMANDLA SECONDARY SCHOOL TO DF JON R34 CONTINUE STRAIGHT THEN TURN RIGHT EED STRAIGHT PICK UP 4 LEARNERS AT HOUSE NO TURN CONTINUE STRAIGHT AND TURN LEFT TO JC	IY HOME WHERE T VER TURN RIGHT TO PICK UP 1 LEAI TRAIGHT TO PICK SARNERS AT HOUS HT AND TURN LEF ROP OFF 10 LEAR TO GRAVEL ROA 0.3880 AT 6:36AM, DIN R34 CONTINUE	THE VEHICLE IS STATIONED TURN RIGHT TO GRAVEL ROAD TO JOIN R33, CONTINUE STRAIGHT THEN TURN RIGHT ON THE RNER AT HOUSE NO.10251 AT 5:45AM, PROCEED STRAIGHT TO UP 2 LEARNERS AT HOUSE NO.10135 AT 05:47AM, 1 LEARNER AT SE NO.10112 AT 5:55AM. MAKE A U-TURN CONTINUE STRAIGHT T TO JOIN R34, CONTINUE STRAIGHT THEN TURN RIGHT TO NERS AT 06:20AM. MAKE A U-TURN CONTINUE STRAIGHT THEN D AT ESGQUMENI TO PICK UP 5 LEARNERS AT HOUSE NO.3762 AT PROCEED STRAIGHT PICK UP 5 LEARNERS AT HOUSE NO.3762 AT E STRAIGHT TO NTSHANGASE PRIMARY SCHOOL TO DROP OFF 14 CHOOL TILL SCHOOL COMES OUT AND THE ROUTES ARE VISE

		transport Department: Transport Province of KwaZulu-Natal		GAZETTE LGKZNG47-2024-FEB REGION: ALL
1)	Application Nun	nber: APP0170293	2)	Gazette Number: LGKZNG47-2024-FEB
3)	Applicant: SC S ID NO. 76112906 Association: NC	39084	4)	Applicant Address: 6855 FRANCE ROAD PHASE 5 FRANCE 3201
5)	Existing Licence ID NO. NOT APF	e Holder: NOT APPLICABLE LICABLE	6)	Existing Licence Holder Address: NOT APPLICABLE
7)	Type of applicat	ion: NEW OPERATING LICENCE	8)	Operating Licence Number: NOTAVAILABLE
9)	Vehicle Type: M	INIBUS	10)	1 X 15 (SEATED) + 0 (STANDING)
11)	Region: UMGUN	IGUNDLOVU		
12.1	HOUSE NO.6855 FROM HOUSE N STORE AREA TC SCHOLARS FRO HOUSE NO.2715 BUFFER APPRO DRIVE STRAIGH PRIMARY SCHO PASSING ALEXA STREET TO ALS STREET SCHOC) PICK UP ONE SCHOLAR FROM HOUSE NO.6854 A M HOUSE NO.3621 AND THEN DRIVE STRAIGHT DC THEN TURN RIGHT JOINING KWANYAMAZANE RO, ACHING THE TAXI RANK TURN RIGHT TO PICK UP T APPROACHING THE FOUR WAY STOP, I TURN RI OL, WHILE WE PROCEED TO GRANGE CLINIC I TUF NDRA POLICE STATION AND ALEX HIGH SCHOOL	ND TURN BACK PI DWN AND TURN LE AD AGAIN I DRIVE ONE SCHOLAR FR GHT JOINING WHI RN LEFT TO TREL/ THEN TURN LEFT RN LEFT TO BERG BERG STREET.	S IN VEHICLE, I DRIVE STRAIGHT LEFT TOWARDS SUPERMARKET ROCEEDING 2616 NYAMAZANE ROAD TO PICK UP THREE EFT TO NTOMBELA ROAD TO PICK UP FOUR SCHOLARS FROM STRAIGHT PASSING THE BRIDGE TO WESTGATE NEXT TO ROM HOUSE NO.1717 WHILE PROCCEDING ON THE SAME ROAD I TE ROAD I DRIVE STRAIGHT DOWN THE ROAD PASSING GRANGE WWAY ROAD PROCEEDING TURN LEFT TO ALEXANDRA ROAD TO COMMERCIAL ROAD GO STRAIGHT AND TURN LEFT GRAYLING IS STREET AND DRIVE STREET TO DROP 5 SCHOLARS AT BERG

		transport Department: Transport Province of KwaZulu-Natal		GAZETTE LGKZNG47-2024-FEB REGION: ALL
1)	Application Num	nber: APP0170312	2)	Gazette Number: LGKZNG47-2024-FEB
3)	Applicant: GZ N ID NO. 81092357 Association: NC	793081	4)	Applicant Address: 56 GEODE HOOP ST LADYSMITH 3370
5)	Existing Licence ID NO. NOT APP	Bit Holder: NOT APPLICABLE LICABLE	6)	Existing Licence Holder Address: NOT APPLICABLE
7)	Type of applicat	ion: NEW OPERATING LICENCE	8)	Operating Licence Number: NOTAVAILABLE
9)	Vehicle Type: M	OTORCAR	10)	1 X 6 (SEATED) + 0 (STANDING)
11)	Region: UTHUK	ELA		
12.1	KZPRERC296069	00 - FROM 56 GEODE HOOP STREET, VAN RIEBEE	CK PARK LADYSM	ITH TO POINTS WITHIN 50KM RADIUS DIRECT AND RETURN.

		transport		GAZETTE
9		Department: Transport		LGKZNG47-2024-FEB
~	Statute State	Province of KwaZulu-Natal		REGION: ALL
1)	Application Nun	nber: APP0170461	2)	Gazette Number: LGKZNG47-2024-FEB
3)	Applicant: F KH ID NO. 77021454 Association: MU		4)	Applicant Address: 102 THE GABLES 176 VICTORIA EMANKMENT DURBAN CENTRAL 4001
5)	Existing Licence ID NO. NOT APF	e Holder: NOT APPLICABLE PLICABLE	6)	Existing Licence Holder Address: NOT APPLICABLE
7)		tion: NEW OPERATING LICENCE	8)	Operating Licence Number: LGKZN1303000471
9)	Vehicle Type: M Region: DURBA		10)	1 X 9-16 (SEATED) + 0 (STANDING)
11) 12.1		0179197 - INTER - CITY TO MITCHELL PARK (MORNING & BEF		
12.1	FROM APPROVE STREET, PICK-U AND ALL THE W AND DROP- OFF LEFT INTO KENT UP AND DROP-C THEN PROCEEE BEREA ROAD TI	ED TAXI RANK IN PINE STREET TURN LEFT INTO GARDINER. IP ALL COMMUTERS INTENDED TO BE CONVEY TO KWAMAS AY TO MORNINGSIDE AND BEREA AREAS THEN PROCEED IN AT DURBAN RAILWAY STATION PICK-UP AND DROP-OFF TH F ROAD PICK-UP AND DROP-OFF AT THE GAME CITY PROCE OFF EN ROUTE THEN TURN LEFT INTO MUSGRAVE ROAD PIC AND TURN LEFT INTO (M13)BEREA ROAD NORTH PICK-UP A	STREET SHU RAN NTO ALE IEN TUF ED INTO CK-UP A AND DR	THEN TURN RIGHT INTO SMITH STREET THEN RIGHT INTO FIELD IK, TEACHERS CENTRE, DURBAN RAILWAY STATION, GAME CITY SERT STREET AND PROCEED INTO (R102) UMGENI ROAD PICK-UP ND D 1ST AVE THEN MITCHELL CIRCLE PROCEED INTO FLORIDA PICK- ND DROP-OFF ALONG THE ROUTE AND AT MUSGRAVE CENTRE OP-OFF THEN TURN RIGHT INTO BOTANIC GARDENS AND ALONG TURN LEFT INTO ALIWAL STREET THEN LEFT INTO PINE STREET
12.2	FROM TAXI RAM SYDNEY ROAD, UP AND DROP C ROAD, PICK UP OR RANKING ON SUPPLIED TO B PRIVATE PROPE BOARD), TURN I UMBILO ROAD, I INTO PINE STRE RIDGE ROAD, TIT TURN LEFT INTO TURN LEFT INTO TURN LEFT INTO TURN REFT INT LOADING ONLY, "ALTERNATIVEF PICK UP AND DF AUGUSTINE HO: DROP OFF FROI	PICK UP AND DROP OFF, THEN RIGHT INTO (M11) MOORE R DFF AT DAVENPORT CENTRE, THEN PROCEED AND TURN RI AND DROP OFF, THEN TURN LEFT INTO CLARK ROAD, PICK V PRIVATE PROPERTY IS NOT PERMITTED WITHOUT THE W OARD), TURN RIGHT INTO ENTABENI HOSPITAL TO PICK UP STY IS NOT PERMITTED WITHOUT THE WRITTEN PERMISSI LEFT INTO SOUTH RIDGE ROAD, RIGHT INTO CLARK ROAD, RIGHT INTO BEREA ROAD, PROCEED TO AND CLARK ROAD, RIGHT INTO DEREA ROAD, PROCEED TO AND ALONG WEST EET INTO TAXI RANK 115.4.1.1 ALTERNATIVE RETURN ROL URN RIGHT INTO CLARK ROAD, TURN RIGHT INTO CHELMSF OMCOPALD ROAD, PICK UP AND DROP OFF, TURN LEFT IN TO MOORE ROAD, PICK UP AND DROP OFF, LEFT INTO UMBI TURN LEFT INTO ALIWAL STREET, LEFT INTO JUBE STREET ROM APPROVED TAXI RANK 115 IN PINE STREET PROCEED ROP OFF AT BUXTON CENTRE (GLENWOOD VILLAGE) THEN SPITAL, THEN TURN RIGHT INTO CLARK ROAD, LEFT INTO SPITAL, THEN TURN RIGHT INTO CLARK ROAD, ELFT INTO SPITAL, THEN TURN RIGHT AND PROCEED AS PER ROUTE 4.1. <i>A</i>	OAD, PI GHT IN UP AND RITTEN AND DF ON OF ULEFT IN STREE ITEFRO ORD RC ORD RC TO TAX TILL MC TURN L OUTH R ALL THE	TURN RIGHT INTO SMITH STREET TO PICK UP, THEN LEFT TO CK UP AND DROP OFF, THEN TURN LEFT INTO BRAND ROAD, PICK TO MCDONALD ROAD, THEN TURN RIGHT INTO CHELMSFORD D ROP OFF, THEN TURN LEFT INTO SOUTH RIDGE ROAD (ENTRY PERMISSION OF THE LANDLORD, A COPY OF WHICH MUST BE ROP OFF FROM ENTABENI HOSPITAL (ENTRY OR RANKING ON THE LANDLORD, A COPY OF WHICH MUST BE SUPPLIED TO THE TO CHELMSFORD ROAD, RIGHT INTO MOORE ROAD, LEFT INTO INTO CHELMSFORD ROAD, RIGHT INTO MOORE ROAD, LEFT INTO AUXIONIG ONLY, TURN LEFT INTO ALWAL STREET, LEFT MENTABENI HOSPITAL PICK UP AND TURN LEFT INTO SOUTH MODAD TO PICK UP AND DROP OFF AT DAVENPORT CENTRE, DAD, TO PICK UP AND DROP OFF AT DAVENPORT CENTRE, D, RIGHT INTO BEREA ROAD, PROCEED TO WEST STREET, OFF- GI RANK 115"4 2CITY TO TOLLGATE (GLENWOOD & BEREA): DORE AS PER ROUTE 4.1 THEN PROCEED ALONG MOORE ROAD, EFT INTO CHELMSFORD ROAD, PICK UP AND DROP OFF AT ST IDGE ROAD, RIGHT INTO ENTABENI HOSPITAL TO PICK UP AND WAY TO UMBILO ROAD, PICK UP AND DROP OFF, TURN RIGHT ALWAL STREET, TURN LEFT INTO PINE STREET AND PROCEED TO
12.3	FROM APPROVE ALL COMMUTER ALONG BEREA F PROCEED THEN PICK-UP AND DF PROCEED INTO UP AND DROP-C CONVEY INTO C PROCEED INTO INTO ALIWAL ST	IS INTENDED TO BE CONVEY TO BEREA ROAD AND BEREA A ROAD THEN TURN RIGHT INTO ESSENWOOD ROAD PICK UP I TURN RIGHT INTO ST THOMAS ROAD PICK-UP AND DROP- ROP-OFF ALONG THE WAY TILL MITCHELL PARK THEN TURN WINDERMERE ROAD, MITCHELL CIRCLE AND PICK-UP AND DFF AT GAME CITY THEN TURN RIGHT INTO (R102)UMGENI F ITY CENTRE, TEACHERS CENTRE, KWAMASHU-RANK, NEW SOLDIERS WAY THEN PROCEED INTO GARDINER STREET REET THEN LEFT INTO PINE STREET WHERE THE STARTING	STREET CENTRE AND DF DFF THE I RIGHT DROP-C ROAD PI LANDS E THEN TU G POINT	FF THEN LEFT INTO 1ST AVE THEN LEFT INTO KENT ROAD, PICK- CK-UP AND DROP-OFF ALL COMMUTERS INTENDED TO BE AST TAXI RANK, WENTWORTH TAXI RANK AND THE WORKSHOP, IRN LEFT INTO WEST STREET DROP-OFF ONLY AND TURN LEFT
12.4	FROM APPROVE FIELD STREET F NEWSPAPERS. PICK-UP AND DF THEN TURN LEF LEFT GOODWILL KENSINGTON HI LEFT INTO TREM	PICK-UP ALL COMMUTERS INTENDED TO BE CONVEY TO KW GAME CITY WINDERMERE CENTRE AND MORNINGSIDE ARE ROP-OFF PROCEED TO MITCHEL CIRCLE RIGHT INTO BURM. TT INTO (R102) UMGENI ROAD THEN TURN LEFT INTO SALISE L DRIVE THEN TURN RIGHT INTO TREMATON. DRIVE PICK-U EIGHTS PICK-UP AND DROP-OFF THEN TURN LEFT INTO NO	STREET (AMASH A, THEN AN DRIV BURY RO P AND D RTH RID	THEN TURN RIGHT INTO SMITH STREET THEN TURN RIGHT INTO U TAXI RANK, TEACHERS CENTRE, STANDARD BANK, NATAL I PROCEED INTO ALBERT STREET THEN PROCEED INTO 1ST AVE (E PROCEED INTO ST.MATHIAS ROAD PICK-UP AND DROP-OFF JAD THEN RIGHT INTO ST.MATHIAS ROAD AND BURMAN DRIVE IROP-OFF THEN TURN RIGHT INTO BURMAN DRIVE TO IGE ROAD THEN TURN LEFT INTO VALLEY VIEW ROAD AND TURN ILL EPSOM ROAD THEN PROCEED ACCORDING TO ROUTE(1) TO

	transport Department: Transport Province of KwaZulu-Natal		GAZETTE LGKZNG47-2024-FEB REGION: ALL
1)	Application Number: APP0170395	2)	Gazette Number: LGKZNG47-2024-FEB
3)	Applicant: VT GOVENDOR ID NO. 6406240191083 Association: NOT AVAILABLE	4)	Applicant Address: ERF 5313 PARKGATE QUEENS PARK AVENUE VERULAM 4339
5)	Existing Licence Holder: NOT APPLICABLE ID NO. NOT APPLICABLE	6)	Existing Licence Holder Address: NOT APPLICABLE
7)	Type of application: NEW OPERATING LICENCE	8)	Operating Licence Number: NOTAVAILABLE
9)	Vehicle Type: OTHER	10)	1 X 0 (SEATED)
11)	Region: ETHEKWENI AND ILEMBE		
12.1	KZPRERC2960984 - SCHOLARS AND THEIR PERSONAL EFFECTS: 11 QUEENS PARK AVENUE, PARKGATE TO LOTUSVILLE PRIMARY SC MY DAILY ROUTE STARTS AT 5.30AM FROM 11 QUEENS PARK AVENL CHILDREN FROM HOUSE NO.40, NO.42, NO.45, NO.47 I THEN TURN LE NO.43, I THEN TURN RIGHT INTO COVENT GARDENS AND PICK UP CH CRESENT AND PICK UP CHILDREN FROM HOUSE NO.2, NO.15, NO.27 CHILDREN FROM HOUSE NO.14, I GET BACK ONTO COLCHESTER CR FROM HOUSE NO.10, I THEN GET BACK ONTO COLCHESTER CRESCE ROBOT INTO SOUTHRIDGE DRIVE THEN TURN LEFT INTO LOTUSVILL 7:30AM. AFTER ALL THE CHILDREN DISEMBARK, I RETURN TO 11 QU AT 1PM I DRIVE BACK TO LOTUSVILLE PRIMARY VIA THE SAME ROUT	JE, PARKGATE, EFT INTO CHAR HILDREN FROM AND NO.43, I T ESCENT AND T ENT AND TURN E ROAD WHICH EENS PARK AV	ING CROSS AND PICK UP CHILDREN FROM HOUSE NO.5, NO.6, HOUSE NO.3, NO.12, I THEN TURN RIGHT INTO COLCHESTER HEN TURN RIGHT INTO BUCKINGHAM STREET AND PICK UP HEN TURN RIGHT INTO KNIGHTS BRIDGE AND PICK UP CHILDREN RIGHT ONTO GREENWOOD CLOSE AND THEN TURN RIGHT AT I TAKES ME TO LOTUSVILLE PRIMARY AT APPROXIMATELY ENUE.

	transport Department: Transport Province of KwaZulu-Natal		GAZETTE LGKZNG47-2024-FEB REGION: ALL
1)	Application Number: APP0170484	2)	Gazette Number: LGKZNG47-2024-FEB
3)	Applicant: SR GWALA ID NO. 9203040796089 Association: NOT AVAILABLE	4)	Applicant Address: 2607 MABANI ROAD SWEETWATER PMB 3201
5)	Existing Licence Holder: NOT APPLICABLE ID NO. NOT APPLICABLE	6)	Existing Licence Holder Address: NOT APPLICABLE
7)	Type of application: NEW OPERATING LICENCE	8)	Operating Licence Number: NOTAVAILABLE
9)	Vehicle Type: MINIBUS	10)	1 X 15 (SEATED) + 0 (STANDING)
11)	Region: UMGUNGUNDLOVU		
12.1	K2PREFC2961180 - SCHOLARS AND THEIR PERSONAL EFFECTS: HOUSE NO.2607 MABANE ROAD TO REGINA PRIMARY SCHOOL THE VEHICLE STARTS AT HOME HOUSE NO.2607 MABANE ROAD P STRAIGHT AT HOUSE NO.2624 AND PICK UP 3 LEARNERS PROCEE LEARNERS PROCEED STRAIGHT AT T.JUNCTION TURN RIGHT PRI LEARNERS PROCEED STRAIGHT AT T.JUNCTION TURN RIGHT PRI LEARNERS PROCEED STRAIGHT PROCEED STRAIGHT AT T.JUNCT HOUSE NO.2654 AND PICK UP 3 LEARNERS PROCEED STRAIGHT EARNERS PROCEED STRAIGHT TO JOIN MBUBU ROAD PROCEED STRAIGHT AT THE CROSS ROADS TURN RIGHT POLED STRAIG STRAIGHT AT THE CROSS ROADS TURN RIGHT TO JOIN PETER KE GREYLING STREET PROCEED STRAIGHT PASS AUTOMOTIVE PAN DROP OFF 5 LEARNERS PROCEED STRAIGHT AT THE CROSS ROAD ROADS TURN LEFT TO JOIN CHURCH STREET PROCEED STRAIGHT THE CROSS ROADS TO JOIN LAHORE ROAD PROCEED STRAIGHT PROCEED STRAIGHT TILL I REACH REGINA PRIMARY SCHOOL AN I RETURN HOME PARK THE VEHICLE AND WAIT FOR SCHOOL DEN	D STRAIGHT TO. DCEED STRAIGHT TION TURN LEFT "ASS THE ROBOT SNS (PMB) PROCE SNS (PMB) PROCE CRCHOFF STREET EL AND PAINT PR LOB TURN RIGHT TI THEN JOIN DO. DS STRAI ROBO DASS THE ROBO D STRAIGHT AT (DAD PROCEED ST D DROP OFF 5 LE	JOIN P399 PROCEED STRAIGHT TO HOUSE NO.2630 AND PICK UP 4 ("WITH P399 PROCEED TO HOUSE NO.2637 AND PICK UP 3 TO JOIN DENNIS SHEPSTONE DRIVE PROCEED STRAIGHT AT S PROCEED STRAIGHT AT HOUSE NO.2667 AND PICK UP 3 JOIN M80 PROCEED STRAIGHT TURN RIGHT TO JOIN ZWARTKOP ED STRAIGHT HEN JOIN MAYOR'S WALK PROCEED STRAIGHT TORIA STREET PROCEED STRAIGHT TOJOIN R103 PROCEED T PROCEED STRAIGHT AT THE CROSS ROADS TURN LEFT TO JOIN COEED STRAIGHT TILL I REACH ALSTON PRIMARY SCHOOL AND TO JOIN RETIEF STREET PROCEED STRAIGHT AT THE CROSS CTOR CHOTA MOTALA ROAD PROCEED STRAIGHT TURN RIGHT AT S PROCEED STRAIGHT AT T-JUNCTION TURN LEFT TO JOIN CROSS ROADS TURN RIGHT TO JOIN BOMBAY ROAD PROCEED RAIGHT AT T-JUNCTION TURN RIGHT TO JOIN RESERVOIR ROAD ARNERS.

		transport Department: Transport Province of KwaZulu-Natal		GAZETTE LGKZNG47-2024-FEB REGION: ALL
1)		nber: APP0170490	2)	Gazette Number: LGKZNG47-2024-FEB
3)	ID NO. 2022/393	SONGOMA TAXIS 504/07 REATER PMB TAXI ASSOCIATION	4)	Applicant Address: P O BOX 41 CAXMI PMB 3201
5)	Existing Licence ID NO. 46032654	e Holder: KC NGCOBO 483088	6)	Existing Licence Holder Address: 26 DEHRADUN ROAD NORTHDALE PIETERMARITZBURG 3201
7)	Type of applicat	tion: NORMAL TRANSFER	8)	Operating Licence Number: LGKZN0403003591
9)	Vehicle Type: M		10)	1 X 15 (SEATED) + 0 (STANDING)
11)	Region: UMGUN	NGUNDLOVU		
	INTO DUNSBY R SURREY ROAD, MARKET ROAD	ROAD INTO GRIMTHORPE ROAD LEFT INTO MURRAY ROAD INTO BOSCHOFF STREET INTO LONGMARKET STREET LEI TO MARKET ROAD TO FREEDOM SQUARE TERMINUS. OUT	INTO HE FT INTO I BOUND:	FORD ROADS ALONG STAMFORD ROAD INTO MCPHRSON ROAD SKETH DRIVE LEFT INTO NEW ENGLAND ROAD RIGHT INTO RETIEF STREET LEFT INTO CHURCH STREET LEFT INTO OLD FROM FREEDOM SQUARE TERMINUS RIGHT INTO LONGMARKET ROUTE TO POINT OF ORIGIN AT LINCOLN MEADE TERMINUS.
12.2	22068T22068T00049165 - MKHONDENI TO FREEDOM SQUARE PIETERMARITZBURG INBOUND: FROM ORIGIN AT MKHONDENI TERMINUS AT CORNER OF SHORTS RETREAT AND LESTER BROWN ROADS INTO SHORTS RETREATS ROAD LEFT INTO PORTLAND ROAD, LEFT INTO CB DOWNS ROAD RIGHT INTO MARKET ROAD INTO N3 LEFT INTO DURBAN ROAD, INTO COMMERCIAL ROAD, RIGHTINTO PORTLAND ROAD, LEFT INTO CB DOWNS ROAD RIGHT INTO MARKET ROAD INTO N3 LEFT INTO DUBBAN ROAD, INTO COMMERCIAL ROAD, RIGHTINTO LONGMARKET STREET, LEFT INTO RETEIF STREET, LEFT INTO CHURCH STREET, LEFT INTO OLD MARKET STREET TO FREEDOM SQUARE TERMINUS. ALTERNATIVE INBOUND: SAME AS ABOVE TO N3, TO CHURCH STREET GREYTOWN ROAD OFF RAMPLEFT INTO CHURCH STREET LEFT INTO OLD MARKET STREET TO FREEDOM SQUARE TERMINUS. OUTBOUND: FROM FREEDOM SQUARE TERMINUS INTO ARCHBELL STREET, LEFT INTOLOOP STREET, RIGHT INTO COMMERCIAL STREET, INTO DURBAN ROAD, LEFT INTO BLACKBURROW ROAD RIGHT INTO HESKETH DRIVE, RIGHT INTO FOXON ROAD, LEFT INTO VARLEY ROAD, RIGHT INTO MURRAY ROAD, LEFT INTO BLACKBURROW ROADS, RIGHT INTO PORTLAND ROAD, RIGHT INTO SHORTS RETREATS ROAD TO MKHONDENI TERMINUS AT CORNER SHORTS RETREAT AND LESTER BROWN ROADS.			
12.3	22068T20018300049166 - LYNFIELD PARK TO FREEDOM SQUARE PIETERMARITZBURG INBOUND: FROM LYNFIELD PARK TERMINUS INTO OLD MAIN ROAD, INTO CB DOWNES ROAD LEFT INTO MARKET STREET LEFT INTO N3 DURBAN ROAD INTO COMMERCIAL ROAD LEFT INTO LONGMARKET STREET, LEFT INTO RETIEF STREET LEFT INTO CHURCH STREET LEFT INTO OLD MARKET STREET TO TERMINUS AT FREEDOM SQUARE. FREED MSQUARE INTO ARCHBELL STREET, RIGHT INTO LOOP STREET, LEFT INTO COMMERCIAL ROAD, INTO DURBAN ROAD, INTO N3, LEFT INTO MARKET STREET, RIGHT INTO CB DOWNES ROAD INTO OLD MAIN ROAD TO TERMINUS AT LYNFIELD PARK.			

		transport		GAZETTE	
Q		Department:		LGKZNG47-2024-FEB	
4		Transport Province of KwaZulu-Natal		REGION: ALL	
1)	Application Nur	nber: APP0170492	2)	Gazette Number: LGKZNG47-2024-FEB	
3)	Applicant: MF L		4)	Applicant Address:	
	ID NO. 7902286233085 Association: KWAMNYANDU TAXI OWNERS ASSOCIATION			R723 XOLO AVENUE UMLAZI TOWNSHIP 4031	
5)	Existing Licenc ID NO. NOT APP	e Holder: NOT APPLICABLE PLICABLE	6)	Existing Licence Holder Address: NOT APPLICABLE	
7)	Type of applica	tion: NEW OPERATING LICENCE	8)	Operating Licence Number: LGKZN1203001369	
9)	Vehicle Type: N	IINIBUS TAXI	10)	1 X 9-16 (SEATED) + 0 (STANDING)	
11)	Region: NINGIZ	MU 2			
12.1	2206QB21004R0	0049767 - UMLAZI SECTION Z TO DURBAN METRO			
	RIGHT INTO 107 LEFT INTO MR6	159, RIGHT INTO SOUTH SPINAL ROAD, TURN INTO (MR60)	, UMBUM	AD 2474 AND RETURN ALONG ROAD 2456, RIGHT INTO ROAD 2403, BULU ROAD TO Y SECTION PHILANI AREA AND RETURN, TURN RIGHT INTO MAYIBUYE DRIVE, TURN LEFT INTO GUM TREE	
12.2	2206QB21004R0	0049768 - UMLAZI SECTION Z TO DURBAN METRO			
	FROM Z RANK JOIN MKHIWANE STREET, LEFT INTO MAYIBUYE DRIVE, TURN RIGHT INTO ROAD 1603, TURN RIGHT INTO UMDLEBE ROAD, RIGHT INTO BANANA ROAD, LEFT JOIN UMDLEBE ROAD, RIGHT INTO ROAD 1603 INTO ROAD 1703, 1702, UNIT 17, TURN RIGHT, JOIN MANGOSUTHU HIGHWAY AND PROCEED AS PER ROUTE 5.				
12.3	FROM Z RANK,	TO NGWENYA GROVE, TURN RIGHT INTO BOYI SIMELANE A	TURN RIG AVENUE,	SHT INTO DINIZULU GROVE, TURN RIGHT INTO BHUBESI PLACE AA, LEFT INTO MUGABE ROAD, LEFT INTO SOUTH SPINAL ROAD AND	
12.4	2206QB21004R0	0049766 - UMLAZI SECTION Z TO DURBAN METRO			
	SECTION, SOUT	'H SPINAL ROAD, TURN INTO BHAMBATHA STREET, TURN I E LN, TURN RIGHT INTO MAFUKUZELA STREET, TURN LEFT	NTO SHA INTO MS	AA AND RETURN RIGHT INTO SOUTH SPINAL ROAD TO CC KA CIRCLE (BB). TURN RIGHT INTO BHAMBATHA STREET, TURN IQHOBOZA CRESCENT, TURN LEFT INTO MNYANDU ROAD, TURN LEFT INTO SOUTH SPINAL ROAD AND PROCEED AND PROCEED AS	
12.5	2206QB21004R0	0049769 - UMLAZI SECTION Z TO DURBAN METRO			
	5.1. FROM Z RANK, JOIN SOUTH SPINAL ROAD, LEFT INTO ROAD 2631 INTO KING SENZANGAKHONA CLOSE AND RETURN RIGHT INTO SOUTH SPINAL ROAD, TURN RIGHT INTO ROAD 2403, INTO MAYIBUYE STREET, TURN LEFT INTO PHAMBILI ROAD, P SECTION, TURN RIGHT INTO MAYIBUYE DRIVE, TURN LEFT INTO ROAD 421 AND JOIN MANGOSUTHU HIGHWAY, V ROBOT, PASS EZIMBUZINI, PASS MSHIYENI HOSPITAL, PASS REUNION, JOIN M30, JOIN M4 FREEWAY TO DURBAN INTO WEST STREET TO POINT ROAD, TURN LEFT INTO FILD STREET, TURN LEFT INTO PINE STREET, ALONG KINGSGATE TO MARKET, TO RANK 101/50 AND RETURN ALONG THE SAME ROUTE IN REVERSE.				
	ROAD, RIGHT IN INTO SARNIA R	ITOMANGOSUTHU HIGHWAY TO SOUTH COAST ROAD PAS	S WEMA,	3HT INTO ROAD 1603, INTOEPHRAIM MDALA INTO MAPHUMULO MOBENI, CLAIRWOOD, LEFT INTO EDWIN SWALES VCDRIVE RIGHT RWICK AVENUE, RIGHT INTO ALICE STREET, RIGHT INTO MARKET	
				IING LEFT INTO EZIMBUZINI TAXI RANK OR PROCEED JOINING OLD IOSI ALBERTLUTHULI FREEWAY AND PROCEED TO RANK 101/50.	
	HIGHWAY INTO	SOSUTHU HIGHWAY TURN LEFT INTO OFF RAMP "TO MSHI SOUTH COAST ROAD AND PROCEED TO THE M4 (INKOSI A IUE, RIGHT INTO ALICE STREET, RIGHT INTO MARKET ROA	LBERT L	SPITAL AND TURNING LEFT INTO AN ONRAMP TO MANGOSUTHU JTHULI FREEWAY). LEFT INTO MOORE ROAD OFF RAMP INTO ROCEED TO RANK 101/50 ON MARKET ROAD.	
	ALTERNATIVE				
	ROAD, INTO LEG	IGHT INTO WEST STREET INTO POINT ROAD, RIGHT "INTO DPARD STREET, INTO WARWICK AVENUE, RIGHT INTO ALIO AND RETURN SUBSTANTIALLY ALONG THE SAME ROUTE II	CE STREE	RACE, RIGHT INTO STANGER STREET, LEFT INTO ORDNANCE ET, RIGHT INTO MARKET ROAD AND PROCEED TO RANK 101/50 ON SE.	
				I INTO ALICE STREET, RIGHT INTO GREYSTREET, RIGHT INTO ANK 101 AND RETURN SUBSTANTIALLY ALONG THE SAME ROUTE	

2		transport Department:		GAZETTE LGKZNG47-2024-FEB		
4	Summer Sum	Transport Province of KwaZulu-Natal		REGION: ALL		
1)	Application Nur	nber: APP0170494	2)	Gazette Number: LGKZNG47-2024-FEB		
3)	Applicant: MF L ID NO. 7902286 Association: KV		4)	Applicant Address: R723 XOLO AVENUE UMLAZI TOWNSHIP UMLAZI 4031		
5)	Existing Licence Holder: NOT APPLICABLE ID NO. NOT APPLICABLE		6)	Existing Licence Holder Address: NOT APPLICABLE		
7)	Type of applica	tion: NEW OPERATING LICENCE	8)	Operating Licence Number: LGKZN1203001365		
9)	Vehicle Type: N	1INIBUS TAXI	10)	1 X 9-16 (SEATED) + 0 (STANDING)		
11)	Region: NINGIZ	MU 2				
12.1	2206QB21004R0	00049767 - UMLAZI SECTION Z TO DURBAN METRO				
	RIGHT INTO 107 LEFT INTO MR6	159. RIGHT INTO SOUTH SPINAL ROAD, TURN INTO (MI	R60). UMBUM	AD 2474 AND RETURN ALONG ROAD 2456, RIGHT INTO ROAD 2403, BULU ROAD TO Y SECTION PHILANI AREA AND RETURN, TURN RIGHT INTO MAYIBUYE DRIVE, TURN LEFT INTO GUM TREE		
12.2	2206QB21004R0	00049768 - UMLAZI SECTION Z TO DURBAN METRO				
	FROM Z RANK JOIN MKHIWANE STREET, LEFT INTO MAYIBUYE DRIVE, TURN RIGHT INTO ROAD 1603, TURN RIGHT INTO UMDLEBE ROAD, RIGHT INTO BANANA ROAD, LEFT JOIN UMDLEBE ROAD, RIGHT INTO ROAD 1603 INTO ROAD 1703, 1702, UNIT 17, TURN RIGHT, JOIN MANGOSUTHU HIGHWAY AND PROCEED AS PER ROUTE 5.					
12.3	FROM Z RANK,	TO NGWENYA GROVE, TURN RIGHT INTO BOYI SIMELA	AD, TURN RIG NE AVENUE,	GHT INTO DINIZULU GROVE, TURN RIGHT INTO BHUBESI PLACE AA, LEFT INTO MUGABE ROAD, LEFT INTO SOUTH SPINAL ROAD AND		
12.4	2206QB21004R0	00049766 - UMLAZI SECTION Z TO DURBAN METRO				
	SECTION, SOUT	I'H SPINAL ROAD, TURN INTO BHAMBATHA STREET, TU E LN, TURN RIGHT INTO MAFUKUZELA STREET, TURN L	RN INTO SHA EFT INTO MS	AA AND RETURN RIGHT INTO SOUTH SPINAL ROAD TO CC KA CIRCLE (BB). TURN RIGHT INTO BHAMBATHA STREET, TURN SQHOBOZA CRESCENT, TURN LEFT INTO MNYANDU ROAD, TURN LEFT INTO SOUTH SPINAL ROAD AND PROCEED AND PROCEED AS		
12.5	2206QB21004R0	00049769 - UMLAZI SECTION Z TO DURBAN METRO				
	ROAD, TURN RI TURN LEFT INT JOIN M4 FREEW	GHT INTO ROAD 2403, INTO MAYIBUYE STREET, TURN O ROAD 421 AND JOIN MANGOSUTHU HIGHWAY, V ROE	LEFT INTO PI 30T, PASS EZ TURN LEFT I	ENZANGAKHONA CLOSE AND RETURN RIGHT INTO SOUTH SPINAL HAMBILI ROAD, P SECTION, TURN RIGHT INTO MAYIBUYE DRIVE, IMBUZINI, PASS MSHIYENI HOSPITAL, PASS REUNION, JOIN M30, NTO FIELD STREET, TURN LEFT INTO PINE STREET, ALONG IN REVERSE.		
	ROAD, RIGHT IN INTO SARNIA RU ROAD AND PRC	JTOMANGOSUTHU HIGHWAY TO SOUTH COAST ROAD OAD, INTO UMBILO ROAD, RIGHTINTO BEREA ROAD, LE DCEED TO MARKET RANK 101/50, AND RETURN.	PASS WEMA, EFT INTO WAR	SHT INTO ROAD 1603, INTOEPHRAIM MDALA INTO MAPHUMULO MOBENI, CLAIRWOOD, LEFT INTO EDWIN SWALES VCDRIVE RIGHT RWICK AVENUE, RIGHT INTO ALICE STREET, RIGHT INTO MARKET		
				NING LEFT INTO EZIMBUZINI TAXI RANK OR PROCEED JOINING OLD (OSI ALBERTLUTHULI FREEWAY AND PROCEED TO RANK 101/50.		
	HIGHWAY INTO	5.4. FROM MANGOSUTHU HIGHWAY TURN LEFT INTO OFF RAMP "TO MSHIYENI HOSPITAL AND TURNING LEFT INTO AN ONRAMP TO MANGOSUTHU HIGHWAY INTO SOUTH COAST ROAD AND PROCEED TO THE M4 (INKOSI ALBERT LUTHULI FREEWAY). LEFT INTO MOORE ROAD OFF RAMP INTO WARWICK AVENUE, RIGHT INTO ALICE STREET, RIGHT INTO MARKET ROAD AND PROCEED TO RANK 101/50 ON MARKET ROAD.				
	ALTERNATIVE					
	ROAD, INTO LEG	IGHT INTO WEST STREET INTO POINT ROAD, RIGHT "IN OPARD STREET, INTO WARWICK AVENUE, RIGHT INTO AND RETURN SUBSTANTIALLY ALONG THE SAME ROU	ALICE STREE	RACE, RIGHT INTO STANGER STREET, LEFT INTO ORDNANCE ET, RIGHT INTO MARKET ROAD AND PROCEED TO RANK 101/50 ON SE.		
				T INTO ALICE STREET, RIGHT INTO GREYSTREET, RIGHT INTO ANK 101 AND RETURN SUBSTANTIALLY ALONG THE SAME ROUTE		

		transport		GAZETTE
27		Department:		LGKZNG47-2024-FEB
-		Transport		REGION: ALL
	AUDITALIUS SUDE	Province of KwaZulu-Natal		REGION. ALL
1)	Application Nur	nber: APP0170495	2)	Gazette Number: LGKZNG47-2024-FEB
3)	Applicant: MF L ID NO. 79022862 Association: KV		4)	Applicant Address: R723 XOLO AVENUE UMLAZI TOWNSHIP UMLAZI 4031
5)	Existing Licence ID NO. NOT APP	e Holder: NOT APPLICABLE PLICABLE	6)	Existing Licence Holder Address: NOT APPLICABLE
7)	Type of applicat	tion: NEW OPERATING LICENCE	8)	Operating Licence Number: LGKZN1203001366
9)	Vehicle Type: M		10)	1 X 9-16 (SEATED) + 0 (STANDING)
11)	Region: NINGIZ			
12.1	FROM Z RANK J RIGHT INTO 107 LEFT INTO MR60 CRESCENT, JOI	'159, RIGHT INTO SOUTH SPINAL ROAD, TURN INTO (MR60), 0, RIGHT INTO ROAD 2103 U SECTION, TURN LEFT INTO ROA N MAYIBUYE DRIVE AND PROCEED AS PER ROUTE 5.	UMBUM	AD 2474 AND RETURN ALONG ROAD 2456, RIGHT INTO ROAD 2403, BULU ROAD TO Y SECTION PHILANI AREA AND RETURN, TURN RIGHT INTO MAYIBUYE DRIVE, TURN LEFT INTO GUM TREE
12.2	FROM Z RANK J	LEFT JOIN UMDLEBE ROAD, RIGHT INTO ROAD 1603 INTO R		INTO ROAD 1603, TURN RIGHT INTO UMDLEBE ROAD, RIGHT INTO 33, 1702, UNIT 17, TURN RIGHT, JOIN MANGOSUTHU HIGHWAY AND
12.3	FROM Z RANK, J	TO NGWENYA GROVE, TURN RIGHT INTO BOYI SIMELANE AV		HT INTO DINIZULU GROVE, TURN RIGHT INTO BHUBESI PLACE AA, LEFT INTO MUGABE ROAD, LEFT INTO SOUTH SPINAL ROAD AND
12.4	2206QB21004R0	0049766 - UMLAZI SECTION Z TO DURBAN METRO		
	SECTION, SOUT	E LN, TURN RIGHT INTO MAFUKUZELA STREET, TURN LEFT I	TO SHA NTO MS	AA AND RETURN RIGHT INTO SOUTH SPINAL ROAD TO CC KA CIRCLE (BB). TURN RIGHT INTO BHAMBATHA STREET, TURN QHOBOZA CRESCENT, TURN LEFT INTO MNYANDU ROAD, TURN LEFT INTO SOUTH SPINAL ROAD AND PROCEED AND PROCEED AS
12.5	2206QB21004R0	0049769 - UMLAZI SECTION Z TO DURBAN METRO		
	ROAD, TURN RI TURN LEFT INT JOIN M4 FREEW	NK, JOIN SOUTH SPINAL ROAD, LEFT INTO ROAD 2631 INTO GHT INTO ROAD 2403, INTO MAYIBUYE STREET, TURN LEFT J ROAD 421 AND JOIN MANGOSUTHU HIGHWAY, V ROBOT, F YAY TO DURBAN INTO WEST STREET TO POINT ROAD, TURI MARKET, TO RANK 101/50 AND RETURN ALONG THE SAME I	INTO PH PASS EZ N LEFT II	
	ROAD, RIGHT IN INTO SARNIA RO	ITOMANGOSUTHU HIGHWAY TO SOUTH COAST ROAD PASS	WEMA,	SHT INTO ROAD 1603, INTOEPHRAIM MDALA INTO MAPHUMULO MOBENI, CLAIRWOOD, LEFT INTO EDWIN SWALES VCDRIVE RIGHT WICK AVENUE, RIGHT INTO ALICE STREET, RIGHT INTO MARKET
	5.3. FROM MANO SOUTH COAST	GOSUTHU HIGHWAY, RIGHT INTO ROAD NO.12 AND PROCEE ROAD, RIGHT INTO SOUTH COAST ROAD, PROCEED TO JOIN	D TURN M4 INK	ING LEFT INTO EZIMBUZINI TAXI RANK OR PROCEED JOINING OLD OSI ALBERTLUTHULI FREEWAY AND PROCEED TO RANK 101/50.
	HIGHWAY INTO	GOSUTHU HIGHWAY TURN LEFT INTO OFF RAMP "TO MSHIY SOUTH COAST ROAD AND PROCEED TO THE M4 (INKOSI AL IUE, RIGHT INTO ALICE STREET, RIGHT INTO MARKET ROAD	BERT LU	SPITAL AND TURNING LEFT INTO AN ONRAMP TO MANGOSUTHU JTHULI FREEWAY). LEFT INTO MOORE ROAD OFF RAMP INTO ROCEED TO RANK 101/50 ON MARKET ROAD.
	ALTERNATIVE			
	ROAD, INTO LEC		STREE	RACE, RIGHT INTO STANGER STREET, LEFT INTO ORDNANCE T, RIGHT INTO MARKET ROAD AND PROCEED TO RANK 101/50 ON SE.
				TINTO ALICE STREET, RIGHT INTO GREYSTREET, RIGHT INTO ANK 101 AND RETURN SUBSTANTIALLY ALONG THE SAME ROUTE

		transport Department: Transport Province of KwaZulu-Natal		GAZETTE LGKZNG47-2024-FEB REGION: ALL
1)	Application Num	nber: APP0170418	2)	Gazette Number: LGKZNG47-2024-FEB
3)	Applicant: TA M. ID NO. 88021002 Association: NO	54086	4)	Applicant Address: 33 BEGONIA DRIVE LADYSMITH 3370
5)	Existing Licence ID NO. NOT APP	Holder: NOT APPLICABLE LICABLE	6)	Existing Licence Holder Address: NOT APPLICABLE
7)	Type of applicat	ion: NEW OPERATING LICENCE	8)	Operating Licence Number: NOTAVAILABLE
9)	Vehicle Type: M	OTORCAR	10)	1 X 4 (SEATED) + 0 (STANDING)
11)	Region: UTHUK	ELA		
12.1	KZPRERC296093	35 - FROM 33 BEGONIA DRIVE, LADYSMITH TO PO	INTS WITHIN 50KM	I RADIUS AND RETURN.

	transport Department: Transport Province of KwaZulu-Natal		GAZETTE LGKZNG47-2024-FEB REGION: ALL
1)	Application Number: APP0169102	2)	Gazette Number: LGKZNG47-2024-FEB
3)	Applicant: KG SHABANGU ID NO. 5606260899082 Association: NOT AVAILABLE	4)	Applicant Address: PO BOX 7020 MADADENI 2951
5)	Existing Licence Holder: NOT APPLICABLE ID NO. NOT APPLICABLE	6)	Existing Licence Holder Address: NOT APPLICABLE
7)	Type of application: NEW OPERATING LICENCE	8)	Operating Licence Number: NOTAVAILABLE
9)	Vehicle Type: MINIBUS	10)	1 X 15 (SEATED) + 0 (STANDING)
11)	Region: UTHUKELA		
12.1	KZPRERC2960886 - SCHOLAR AND THEIR PERSONAL EFFECTS: HOUSE F1242 SECTION 5 MADADENI TO KLEIN SPOORTJIES PRIMARY S STARTING AT HOUSE F1242 SECTION 5 MADADENI, DRIVE STRAIGHT TO STRAIGHT TURN RIGHT TO LOCAL STREET DRIVE STRAIGHT TO MAIN R STRAIGHT TO K SECTION 3 MADADENI, DRIVE STRAIGHT TURN LEFT ON LEARNERS, DRIVE STRAIGHT TURN RIGHT ON LOCAL STREET TO HOUS TURN RIGHT ON LOCAL STREET TO HOUSE K 42 SECTION 3 MADADENI HOUSE K 150 SECTION 3 MADADENI TO PICK UP 1 LEARNER, DRIVE STR SECTION 3 MADADENI TO PICK UP 1 LEARNER, DRIVE STRAIGHT TO LOC MADADENI TO PICK UP 2 LEARNERS, DRIVE STRAIGHT TO LOC MADADENI TO PICK UP 2 LEARNERS, DRIVE STRAIGHT TO LOC MADADENI TO PICK UP 2 LEARNERS, DRIVE STRAIGHT TO LOC MADADENI TO PICK UP 2 LEARNERS, DRIVE STRAIGHT TO LOC MADADENI TO PICK UP 2 LEARNERS, DRIVE STRAIGHT TO LOC MADADENI TO PICK UP 2 LEARNERS, DRIVE STRAIGHT TO LOC MADADENI TO PICK UP 2 LEARNERS, DRIVE STRAIGHT TO LOC MADADENI TO PICK UP 1 LEARNER, DRIVE STRAIGHT TO LOC MADADENI TO PICK UP 2 LEARNERS DRIVE STRAIGHT TO LOC MADADENI TO PICK UP 2 LEARNERS DRIVE STRAIGHT TO LOC MADADENI TO PICK UP 2 LEARNERS DRIVE STRAIGHT TO LOC MADADENI TO PICK UP 2 LEARNERS DRIVE STRAIGHT TO LOC MADADENI TO PICK UP 2 LEARNERS DRIVE STRAIGHT TO DO LEARNERS DRIVE STRAIGHT TURN LEFT ON LOCAL STREET TURN RIG JOIN ALBERT WESSELS ROAD TO NEWCASTLE SAPS DRIVE STRAIGHT AND TO STRAIGHT AND PASS NEWCASTLE SAPS DRIVE STRAIGHT PASS I SET (DRIVE STRAIGHT AND TURN LEFT ON THE DROPPING ZONE AND DROP LEFT TO HOSPITAL STREET AND DRIVE STRAIGHT THEN TURN RIGHT SPOORTJIES PRIMARY SCHOOL AND DROP OFF 9 LEARNERS. IN THE AFTERNOON USE THE SAME ROUTE IN REVERSE TO PICK UP LE	D HOUSE F1: OAD AND D V LOCAL STF EK 821 SEC TO PICK UP VAIGHT TO L CAL STREET ET TURN RIC RIVE STRAIN TT O JOIN "PASS 2 SE OF ROBOT / 6 LEARNER O BIRD STR	RIVE STRAIGHT AND TURN RIGHT THEN TURN LEFT DRIVE REET TO HOUSE K 160 SECTION 3 MADADENI TO PICK UP 4 TION 3 MADADENI TO PICK UP 1 LEARNER, DRIVE STRAIGHT 1 LEARNER, DRIVE STRAIGHT TURN RIGHT ON LOCAL STREET TO OCAL STREET TURN RIGHT DRIVE STRAIGHT TO HOUSE K 101 GHT DRIVE STRAIGHT TO HOUSE K 109 SECTION 3 GHT DRIVE STRAIGHT TO HOUSE K 109 SECTION 3 GHT OHOUSE K 123 SECTION 3 MADADENI TO GHT TO HOUSE K 123 SECTION 3 MADADENI TO TO ROBOT AND DRIVE STRAIGHT TURN RIGHT ON THE ROBOT TO TS OF ROBOT AND TURN RIGHT TURN RIGHT ON THE ROBOT TO TS OF ROBOT AND TURN RIGHT TO JOIN ALLEN STREET, DRIVE NAD TURN RIGHT ON THE ROBOT TO JOIN PATERSON STREET S AT NEWCASTLE E.C.D CENTER DRIVE STRAIGHT AND TURN EET AND DRIVE STRAIGHT TO DROPPING ZONE AT KLEIN

5		transport		GAZETTE	
4		Transport Province of KwaZulu-Natal		REGION: ALL	
1)	Application Nun	nber: APP0169578	2)	Gazette Number: LGKZNG47-2024-FEB	
3)	Applicant: F PIE ID NO. 71120703	NAAR	4)	Applicant Address: 22 JOHN ROSE DRIVE MARIANRIDGE 3610	
5)	Existing Licence ID NO. 60070752	e Holder: CL PIENAAR 217082	6)	Existing Licence Holder Address: 22 JOHN ROSE DRIVE MARIANNRIDGE 3605	
7)	Type of applicat	ion: RENEWAL AND DECEASED TRANSFER	8)	Operating Licence Number: LGKZN1503000422	
9)	Vehicle Type: M	INIBUS	10)	1 X 13 (SEATED) + 0 (STANDING)	
11)	Region: DURBA	NWEST			
12.1	2206RK2209WC0	00049689 - PINETOWN TO ISIPINGO			
	TAXI STOP, DRC COAST ROAD, L RANK AT THE IN LEFT INTO N2 AI RIGHT INTO ESC STREET DROPP RANK.	OPPING PASSENGERS-TAKE RIGHT INTO M30/SOUTH COA: EFT INTO R102 DROPPING PASSENGERS, BECOMING JEFI TERSECTION OF OLD MAIN ROAD AND PARDY ROAD. RET ND TAKE LEFT TO N3 TAKE LEFT INTO M13, TAKE LEFT ED COMBE ROAD, DROPPING PASSENGERS AT FRAME TAXI S ING PASSENGERSTURN RIGHT INTO OLD MAIN ROAD, LI	ST ROAD, FELS ROA URN TRII EN ROAD TOP, TUP	EXIT 154 LEFT INTO GRIMSBY ROAD, PASS CLAIRWOOD HOSPITAL), LEFT INTO PRINCE MCWAYIZENI DRIVE, LEFT INTO OLD SOUTH AD, LEFT ALONG JEFFELS ROAD, RIGHT INTO OLD MAIN ROAD AND IP: RETURN TO M35/OLD MAIN ROAD, TURN RIGHT INTO R102 AND D, RIGHT M5/ STAPLETON ROAD, LEFT M31/OLD MAIN ROAD, TURN RN LEFT TAKE SHEPSTONE ROAD, TURN RIGHT INTO CROMPTON ERSON ROAD, LEFT STANFIELD LANE, RIGHT HILL STREET TAXI	
12.2	2206RK21004R0	0049691 - PINETOWN TO DURBAN.			
	AND PROCEED AND TURN LEFT ROAD AND PRO RETURN TO N3	TO JOIN N3 TO DURBAN. UPON ENTERING DURBAN PROC OFF THE N3 AT TOLLGATE TO DROP OFF ONLY. RETURN CEED TO RANK 122 TO DROP OFF AND PICK UP PASSENG	eed left Onto Na Ers. Ts highv	EFT INTO OLD MAIN ROAD (M31) AN PROCEED TO JOIN INTO M13 T TO BRICK FIELD ROAD TO DROP OFF ONLY AND RETURN INTO N3 I3 AND PROCEED TO OLD DUTCH ROAD, TURN RIGHT INTO MARKET WAY AND PROCEED ALONG M13 INTO OLD MAIN ROAD (M31)AND STREET.	
	ALTERNATIVE 1				
	BECOMING JAN			HT INTO OLD MAIN ROAD (M31) AND PROCEED ALONG (M31 TO M13 D TO OLD DUTCH ROAD, RIGHT INTO MARKET ROAD TO RANK 122	
12.3	2206RK22065P0	0049688 - PINETOWN TO HAMMERSDALE			
	MAIN RD, RIGHT EMBERTON TAX TO CLIFFDALE T WALLERS GARA PASSENGERS-C TO UNIT 3 (C) TA	INTO M13 PROCEED TO KLOOF TAXI STOP-DROPPING -1 (1 STOP DROPPING AND PICKING UP PASSENGERS -TO P AXI STOP DROPPING AND PICKING UP PASSENGERS -OO (GE TAXI STOP DROPPING AND PICKING UP PASSENGERS (ROSS THE BRIDGE TOWARDS MPUMALANGA T/SHIP TURI XXI STOP DROPPING AND PICKING UP PASSENGERS UNIT	TO GILLIT OLO PON I THE N3 / I-HAMMAI N LEFT TO 4(D) TAX	OINING ANDERSON ROAD - TURN LEFT AT THE ROBOT INTO OLD IS TAXI STOP DROPPING AND PICKING UP PASSENGERS- TO YY TAXI STOP DROPPING AND PICKING UP PASSENGERS JOIN N3- AT THE HAMMARSDALE INTERCHANGE TURN LEFT INTO P385 PASS RSDALE (WEBBER) TAXI STOP DROPPING AND PICKING UP 'O UNIT 6(H) TAXI STOP DROPPING AND PICKING UP PASSENGERS- (I STOP DROPPING AND PICKING UP PASSENGERS- UK STOP DROPPING AND PICKING UP PASSENGERS-UNIT 1 (A), BACK FURN TO PINETOWN TAXI RANK ALONG THE SAME ROUTE.	
	NB : ROUTE TO PER DAY.	BE OPERATED STRICTLY IN ACCORDANCE WITH AGREEM	ENT WITH	H MPUMALANGA TAXI ASSOCIATION – LIMITED TO 37 VEHICLES	
	1.2 PINETOWN T	AXI RANK TO HAMMARSDALE INDUSTRIAL AREA.			
	FROM PINETOWN HILL STREET TAXI RANK, RIGHT HILL STREET THEN JOINING ANDERSON ROAD TURN LEFT INTO OLD MAIN RD PROCEED AND TURN RIGHT INTO M13 PASS KLOOF, DROOPING AND PICKING UP PASSENGERS, TO MAYTIME, DROPPING AND PICKING UP PASSENGERS, TO GILLITS DROPPING AND PICKING UP PASSENGERS, TO EMBERTON DROPPING AND PICKING UP PASSENGERS, TO POLO PONY DROPPING AND PICKING UP PASSENGERS-JOINING N3 CLIFFDALE TAXI STOP DROPPING AND PICKING UP PASSENGERS, AND RETURN TO N3 AND PROCEED TO HAMMARSDALE INTERCHANGE, LEFT INTO 9385 DROPPING AND PICKING UP PASSENGERS, TO WALLERS GARAGE, DROPPING AND PICKING UP PASSENGERS, TURN LEFT TOWARDS HAMMARSDALE INDUSTRIAL AREA, DROPPING AND PICKING UP PASSENGERS, TURN RIGHT TO HAMMARSDALE SHOPPING CENTRE DROPPING AND PICKING UP PASSENGERS, TURN RIGHT TO UMLABA VILLAGE, DROPPING AND PICKING UP PASSENGERS, RETURN BACK TO PINETOWN ALONG THE SAME ROUTE DROPPING GHT DI CIKING UP PASSENGERS AND RETURN ALONG THE SAME ROUTE IN REVERSE.				
	NB : ROUTE TO PER DAY.	BE OPERATED STRICTLY IN ACCORDANCE WITH AGREEM	ENT WITH	H MPUMALANGA TAXI ASSOCIATION - LIMITED TO 37 VEHICLES	
12.4	2206RK2206SA0	0049693 - PINETOWN TO PHOENIX			
	PASSENGERS, 1			NG ANDERSON ROAD, RIGHT INTO OLD MAIN ROAD PICKING UP O THE M41 OFF-RAMP INTO PHOENIX HIGHWAY AND PROCEED TO	
12.5	2206RK2206L700	0049690 - 4. PINETOWN TO SPRINGFIELD PARK.			
	PROCEED ALON	IG M19 TO THE INTERSECTION WITH N2. TURNS LEFT SER	VICE RO	INTO OLD MAIN ROAD (M31) LEFT INTO ST. JOHNS AVENUE (M19),)AD, RIGHT INANDA ROAD (M21) AND PROCEED TO SPRINGFIELD RN ALONG THE SAME ROUTE TO PINETOWN IN REVERSE.	
	NB: NO RANKING	G IS PERMITTED IN SPRINGFIELD AND PASSENGERS MAY	ONLY BE	E PICKED UP AND OR SET AT DESIGNATED TAXI STOPS.	
12.6	KZN601NS11678	1 - PINETOWN TO WESTVILLE PRISON			
	N3, OFF RAMP T			OLD MAIN ROAD, RIGHT TO STAPLETON ROAD, LEFT TO M13, INTO D WESTVILLE PRISON AND RETURN ON THE SAME ROUTE TO	



		transport Department: Transport Province of KwaZulu-Natal		GAZETTE LGKZNG47-2024-FEB REGION: ALL
1)	Application Nun	nber: APP0170476	2)	Gazette Number: LGKZNG47-2024-FEB
3)	Applicant: ZJ MI ID NO. 71110403 Association: NC	393082	4)	Applicant Address: 5287 PHASE 1 FRANCE PMB 3201
5)	Existing Licence ID NO. NOT APP	B Holder: NOT APPLICABLE LICABLE	6)	Existing Licence Holder Address: NOT APPLICABLE
7)	Type of applicat	ion: NEW OPERATING LICENCE	8)	Operating Licence Number: NOTAVAILABLE
9)	Vehicle Type: M	INIBUS	10)	1 X 15 (SEATED) + 0 (STANDING)
11)	Region: UMGUN	IGUNDLOVU		
12.1	KZPRERC2961033 - SCHOLARS AND THEIR PERSONAL EFFECTS: 5288 PHASE 1 FRANCE TO THORNVILLE PRIMARY SCHOOL I START FROM 5288 PHASE 1 FRANCE @ 06H40AM, PICK UP BAYANDA DLAMINI, SNAKHOKONKE DLAMINI, MNQOBI DLAMINI AND JOIN 5681 ROAD 12 GO STRAIGHT DOWN AND TURN RIGHT TO 7091 ROAD 10 AND TURN LEFT AT HOUSE NO.7495 PHASE 5 PICK UP ASEMAHLE SHOBA GO STRAIGHT TO NO.7496 PHASE 5 PICK UP SNIKIWE DLAMINI AND TURN OUT AND JOIN 50 CENT STREET GO STRAIGHT HOUSE NO.6714 PHASE 5 PICK UP SNOKUHLE NXUMALO, GO STRAIGHT UP AND TURN RIGHT TO 7096 ROAD 10 STRAIGHT TO HOUSE NO.6718 PHASE 5 TO PICK UP ZANOKUHLE NDIMA GO STRAIGHT TO HOUSE NO.6720 PHASE 5 PICK UP ZIBUSISO PHAKATHI AND MAWANDE ZULU GO STRAIGHT AND TURN LEFT, STRAIGHT UP TO HOUSE NO.6730 PHASE 5 TO PICK UP AMAHLE MBANJWA AND HOUSE NO.6721 PHASE 5 PICK UP ASEMAHLE MDLALOSE AND NKAZIMULO NKANDE TURN BACK TO 568 ROAD 12 STRAIGHT UP AND TURN RIGHT TO HOUSE NO.6715 PHASE 5 PICK UP ASEMAHLE MIDLALOSE AND NKAZIMULO NKANDE TURN BACK TO 568 ROAD 12 STRAIGHT UP AND TURN RIGHT TO HOUSE NO.5715 PHASE 1 TO PICK UP AMAHLE MNGUNI AND TURN BACK TO 568 ROAD 12 STRAIGHT UP AND JOIN R56 STRAIGHT PASSED THORNVILLE VILLAGE AND WOOD FIRM ON LEFT SIDE AND TURN LEFT AND RIGHT AT BP GARAGE THEN SCHOOL THORNVILLE PRIMARY SCHOOL SITUATED BETWEEN POLICE STATION AND BP GARAGE. I FINISHED DROP OFF AT 07H30AM. IN THE AFTERNOON. I START AT 14H00, PICK UP LICK UP CANALT O TJUNCTION AND JOIN R56 STRAIGHT TO FRANCE AND DROP OFF ALL CHILDREN ACCORDING TO THEIR PICK UPS.			

	Depart Transp			GAZETTE LGKZNG47-2024-FEB REGION: ALL
1)	Application Number: APP	0170483	2)	Gazette Number: LGKZNG47-2024-FEB
3)	Applicant: MK NAICKER ID NO. 5001275118084 Association: KLIPRIVER	TAXI ASSOCIATION	4)	Applicant Address: P.O BOX 8 POPPY CRESCENT
5)	Existing Licence Holder: ID NO. NOT APPLICABLE	NOT APPLICABLE	6)	3370 Existing Licence Holder Address: NOT APPLICABLE
7)	Type of application: NEW	OPERATING LICENCE	8)	Operating Licence Number: LGKZN0303000146
9)	Vehicle Type: MINIBUS		10)	1 X 15 (SEATED) + 0 (STANDING)
11)	Region: UTHUKELA			
12.1	INBOUND FROM APPROVED TAXI RA TURN LEFT INTO MARUTH, INTO LUPIN AVENUES, TUF DRIVE, TURN LEFT INTO C INTO AZALEA DRIVE, TURN ROAD, INTO ROSE PARK T RIGHT INTO MOSQUE ROAD INTO AGRA ROAD, INTO HI INTO KHANDAHAR AVENUI OUTBOUND FROM LYELL STREET TAXI INTO LEONARD ROAD, TUF INTO KHANDAHAR AVENUI ROAD, RIGHT INTO SIMLA CALCUTTA, RIGHT INTO KH CLEOME DRIVE, LEFT INTO INTO RFOTEA DRIVE, RIGH	TURN LEFT INTO CIRCLE NDOMBA, TUR RN LEFT TO WILLOW DRIVE RIGHT INTO LEOME DRIVE, RIGHT INTO CELOSIA CRI I RIGHT INTO JANTHA STREET, TURN LE HOUGHT DEHLI ROAD RIGHT INTO NEI D, TURN RIGHT INTO RIZA AVENUE, TUR GHLAND ROAD, INTO BURMA ROAD, TUF GOVER SHEPSTONE BRIDGE, INTO QUE RANK, TURN RIGHT INTO QUEEN STREET INTO QUALITY STREET INTO QUE RANK, TURN RIGHT INTO QUEEN STREET INTO SIMLA ROAD, TURN ROAD, LEFT INTO NEHRU ROAD, THROU ANDAHAR AVENUE, LEFT INTO JANTHA D CELOSIA CRESCENT, RIGHT INTO CLEG GHT INTO WARUTH, RIGHT INTO LUPIN AVEI GHT INTO WARUTH, RIGHT INTO MARUL	NTO JUPITER, TU NN LEFT MARUTH, PROTEA DRIVE, T SECENT, TURN LE FT INTO KHANDA HRU ROAD, TURN NN LEFT INTO SIM EN STREET, TURI ET OVER SHEPST RMA ROAD, INTO LEFT INTO RIZA. GH DEHLI ROAD, STREET, RIGHT I DME DRIVE, RIGH UE, INTO CENTE	K. RN RIGHT INTO BEGONIA ROAD, TURN LEFT INTO MARULA ROAD, TURN LEFT ELM PLACE, THEN LEFT INTO CENTENARY ROAD, URN LEFT INTO DLANTUS CRESCENT, TURN LEFT INTO PROTEA FIT INTO CLOME ORIVE, TURN RIGHT INTO PROTEA DRIVE, LEFT HAR AVENUE, RIGHT INTO CALCUTTA, TURN LEFT INTO DENLL A ROAD, TURN LEFT INTO CALCUTTA, TURN LEFT INTO DENLL A ROAD, TURN LEFT INTO KHANDAHAR AVENUE, TURN RIGHT JALITY STREET, TURN LEFT INTO KHANDAHAR AVENUE, TURN RIGHT JALITY STREET, TURN LEFT INTO KHANDAHAR AVENUE, TURN RIGHT N LEFT INTO APPROVED TAXI RANK IN LYELL STREET. ONE BRIDGE, TURN LEFT INTO KHANDAHAR AVENUE, TURN RIGHT HIGHLAND ROAD, TURN LEFT INTO AGRA ROAD, TURN RIGHT HIGHLAND ROAD, TURN LEFT INTO AGRA ROAD, TURN RIGHT INTO ROSE PARK, RIGHT INTO DENLI ROAD, LEFT INTO NTO AZALEA DRIVE, LEFT INTO PROTEA DRIVE, RIGHT INTO TINTO PROTEA DRIVE, RIGHT INTO DLANTUS CRESCENT, LEFT INARY ROAD, RIGHT INTO ELM PLACE, RIGHT LEFT INTO MARUTH, O BEGONIA ROAD, LEFT INTO JUNIPER INTO CENTENARY ROAD

		transport Department: Transport Province of KwaZulu-Natal		GAZETTE LGKZNG47-2024-FEB REGION: ALL
1)	Application Num	nber: APP0170433	2)	Gazette Number: LGKZNG47-2024-FEB
3)	Applicant: ET T\ ID NO. 60083057 Association: NC	71088	4)	Applicant Address: P.O BOX 1844 NEWCATLE 2940
5)	Existing Licence ID NO. NOT APP	Holder: NOT APPLICABLE LICABLE	6)	Existing Licence Holder Address: NOT APPLICABLE
7)	Type of applicat	ion: NEW OPERATING LICENCE	8)	Operating Licence Number: NOTAVAILABLE
9)	Vehicle Type: M	ETERED TAXI	10)	1 X 0-8 (SEATED) + 0 (STANDING)
11)	Region: UTHUK	ELA		
12.1	KZPRERC296108	32 - STARTING POINT: 20 TIELMAN ROOS AVENUE	, BARRY HERTZOO	G PARK TO THE POINTS WITHIN 50KM RADIUS AND RETURN.

		transport Department: Transport Province of KwaZulu-Natal		GAZETTE LGKZNG47-2024-FEB REGION: ALL
1)	Application Nun	nber: APP0168919	2)	Gazette Number: LGKZNG47-2024-FEB
3)	Applicant: S PR ID NO. 77102807 Association: SY		4)	Applicant Address: 05 BUTCHER ROAD SYDENHAM 4091
5)	Existing Licence ID NO. NOT APF	9 Holder: NOT APPLICABLE LICABLE	6)	Existing Licence Holder Address: NOT APPLICABLE
7)	Type of applicat	ion: NEW OPERATING LICENCE	8)	Operating Licence Number: LGKZN1302000159
9)	Vehicle Type: M	IDIBUS	10)	1 X 16 (SEATED) + 0 (STANDING)
11)	Region: DURBA	N CENTRAL		
12.1	DURBAN TO SYI FROM APPROVE LEOPOLD STRE WESTERN FREE JESUS DOME CI STANLEY COPLI SUPPLY ROAD I TURNING RIGHT THE STARTING ABREY ROAD, IN EASTBOUND, AL LEFT INTO FIET RANK 53A. NE: F.	ET, INTO MARKET ROAD, RIGHT INTO SMITH STREET, J WAY (N3), WESTBOUND, ALONG N3, LEFT INTO BRICKI RISTIAN CENTRE, TURNING RIGHT INTO WATERFALL EY DRIVE, TURNING LEFT INTO ALPINE ROAD, PROCEE EFT INTO ELECTRON ROAD, INTO ROYAL PALM, RIGH INTO STANLEY COPLEY DRIVE, TO THE END POINT OI POINT ON STANLEY COPLEY DRIVE, OUTSIDE KING GE ITO SPARKS ROAD, TURNING RIGHT INTO RANDLES R ONG THE N3, INTO OLD DUTCH ROAD INTO ALICE STR 5 STREET, RIGHT INTO PRINCE EDWARD STREET, RIG	RIGHT INTO W FIELD ROAD ED ALONG ALI T INTO INTER N STANLEY C CORGE HOSPI (OAD, LEFT AL REET, RIGHT II HT INTO SOLL T THE TAXI ST	AT INTO PINE STREET, RIGHT INTO RUSSEL STREET, LEFT INTO /ARWICK AVENUE, LEFT INTO CONNONGATE ROAD, INTO OFF-RAMP, INTO GARTH ROAD, ALONG GARTH ROAD PASSING EED STRAIGHT INTO RANDLES ROAD, TURNING RIGHT INTO PINE INTO INTERSITE AVENUE, THEN LEFT INTO ILALA ROAD, INTO SITE AVENUE, INTO ALPINE ROAD PROCEED ALONG ALPINE OPLEY DRIVE, NEAR KING GEORGE HOSPITAL'S MAIN GATE, FROM TAL, PROCEED STRAIGHT INTO RIPPON ROAD, TURN LEFT INTO ONG RANDLES ROAD INTO WESTERN FREEWAY (N3), NTO GREY STREET, TURNING LEFT INTO COMMERCIAL ROAD, DIERS WAY AND PROCEED TO THE END POINT ON SOLDIERS WAY, 'OPS PROVIDED AND AUTHORISED BY THE MUNICIPALITY.

		transport Department: Transport Province of KwaZulu-Natal		GAZETTE LGKZNG47-2024-FEB REGION: ALL	
1)	Application Nur	nber: APP0170510	2)	Gazette Number: LGKZNG47-2024-FEB	
3)	Applicant: DP N ID NO. 61091903 Association: ES		4)	Applicant Address: P.O BOX 572 ESTCOURT 3310	
5)	Existing Licence ID NO. NOT APP	e Holder: NOT APPLICABLE PLICABLE	6)	Existing Licence Holder Address: NOT APPLICABLE	
7)	Type of applicat	tion: NEW OPERATING LICENCE	8)	Operating Licence Number: NOTAVAILABLE	
ý 9)	Vehicle Type: M	INIBUS	10)	1 X 15 (SEATED) + 0 (STANDING)	
11)	Region: UTHUK	ELA			
12.1	FROM APPROVE Q. DEPO, FIVE F OFFLOADING TU STREET INTO TA	ROOM, NKWEZELA, TURN LEFT TO LOCKSLOY, NEWLAN JRN RIGHT INTO P29 NTABAMHLOPHE ROAD INTO MAR AXI RANK, OFFLOADING AND LOADING AND RETURN AI	IDS, LOADIN TIN ROAD, H	AND WEMBEZI RANK, INTO LONGHOMES, MAHHASHINI, KHWEZI, V. G AND OFFLOADING AND TURN INTO C SECTION LOADING AND IELLET ROAD, CONNOR STREET AND TURN LEFT INTO ALEXANDRA DRWARD ROUTE IN REVERSE.	
ALTERNATIVE ROUTE FROM P29 NTABAMHLOPHE ROAD, INTO HARRY MILLER ROAD, SUBWAY ROAD, ALBERT STREET, PHILLIP STREET, AND TURN RIGHT INTO ALEXANDRA STREET INTO TAXI RANK, OFFLOADING, LOADING AND RETURN THE FORWARD ROUTE IN REVERSE.					
	SETTING DOWN	AND PICKING UP PASSENGERS:			
	1. BACON FACTORY ROAD R103 INTO CONNOR STREET INTO ALEXANDRA STREET INTO TAXI RANK. 2. NARROWTEX INTO LOSKOP ROAD. 3. MASONITE INTO BROMCLIFFE ROAD. 4. MASONITE INTO BANK ROAD. 5. MOSALC INTO BANK ROAD.				
12.2	2202EN2202DR1	0050199 - HLATHIKHULU TO MOOI RIVER			
	FROM HLATHIK		K. P. X. 0088 M	MOOI RIVER TAXI RANK AND RETURN ALONG THE FORWARD	
12.3	2202EN2202EN0 PASSENGERS E		POINT WITHI	N THE PROVINCE KZN ONLY. NO PICKING OR SETTING DOWN OF	
12.4	FROM APPROVE ALEXANDRA ST		T AND RETU	ITO R103, INTO LORNE STREET, INTO HARDING STREET, INTO IRN ALONG THE FORWARD ROUTE IN REVERSE (SUBJECT TO	
	ALTERNATIVE ROUTE. FROM APPROVED TAXI RANK IN FRERE, TURN RIGHT INTO R103, INTO LORNE STREET, INTO HARDING STREET, TURN INTO ALEXANDRA STREET INTO APPROVED TAXI RANK IN ALEXANDRA STREET AND RETURN ALONG FORWARD ROUTE IN REVERSE. SETTING DOWN AND PICKING UP PASSENGERS. 1. BACON FACTORY ROAD R103 INTO CONNOR STREET INTO ALEXANDRA STREET INTO TAXI RANK. 2. NARROWTEX INTO LOSKOP ROAD. 3. MASONITE INTO BROMCLIFFE ROAD. 4. MASONITE INTO BANK ROAD.				
12.5	FROM APPROVE PROCEED ALON ROAD, RICHMO	IG P29 OFFLOADING, PASS SHAYAMOYA, NEWLANDS, I	LOCKSLOY, V	DADING TOWARDS ESCOURT PASS UMTSHEZI HIGH SCHOOL, WEMBEZI TOWNSHIP ALONG P29 INTO MARTIN ROAD, HELLET NTO TAXI RANK OFFLOAD AND LOAD AND RETURN ALONG	
	ALTERNATIVE R FROM P29 INTO	OUTE HARRY MILLER ROAD, ALBERT STREET, INTO PHILLIP	STREET ANI	D ALONG ALEXANDRA STREET, INTO TAXI RANK.	
12.6	FROM APPROVE	0050183 - ESTCOURT TO MABHALONINI ED TAXI RANK IN MABHALONINI, INTO AND ALONG R103 LEXANDRA STREET, INTO ALEXANDRA STREET TAXI R	3, INTO DRUM ANK AND RE	IMOND ROAD, LEFT INTO ALBERT STREET, RIGHT INTO PHILLIP TURN ALONG THE FORWARD ROUTE IN REVERSE.	
12.7	FROM APPROVE	0050184 - ESIGODLWENI TO ESTCOURT ED TAXI RANK IN ESIGODLWENI, INTO R17, INTO AND A LEXANDRA TAXI RANK AND RETURN ALONG FORWARI		INTO LORNE STREET, INTO HARDING STREET, INTO ALEXANDRA REVERSE.	

		transport Department: Transport Province of KwaZulu-Nata		GAZETTE LGKZNG47-2024-FEB REGION: ALL
12.8	2202EN2202EN	00050198 - HLATHIKHULU TO ESCOURT		
	POLICE STATIO	N, TURN TO P29 LOADING ALONG THE	1326, INTO P391, ALONG D1240, PROCEED ALONG ROUTE UP DUTCH GOODHOME, OFFLOADING ON I INTO ALEXANDRA STREET INTO TAXI RANK ESC	ILY ALONG P29 INTO MARTIN ROAD, HELLET
	FROM APPROV	ED TAXI RANK IN HLATHIKHULU P170, I REET RANK ESCOURT, DIRECT AND RI	NTO R103, INTO DRUMMOND ROAD, INTO ALBERT ETURN .	STREET INTO HARDING STREET, INTO
		ED TAXI RANK IN HLATHIKHULU P171 IN IDRA STREET INTO TAXI RANK ESCOUF	ITO R103, INTO P29, HARRY MILLER ROAD, SUBW RT AND RETURN.	AY ROAD, ALBERT STREET, PHILLIP STREET,
			28 JOIN P379, PASSING KWADLAMINI, KWANDABA STREET, ALEXANDRA STREET, INTO TAXI RANK	
	SETTING DOWN	AND PICKING UP PASSENGERS:		
	2. NARROWTEX 3. MASONITE IN	(INTO LOSKOP ROAD; ITO BROOMCLIFFE ROAD; ITO BANK ROAD; AND	T INTO ALEXANDRA STREET INTO TAXI RANK.	
12.9		00050201 - ESCOURT HOSTEL TO ESCO	URT	
	DRUMMOND RC		T, RIGHT INTO HARDING STREET, LEFT INTO ALBI 103, LEFT INTO KEMPS ROAD AND PROCEED TO	
12.10	FROM APPROV NTABAMHLOPH	E ROAD, OFFLOADING ONLY, PASS SH	I 379 LOADING AND OFFLOADING INTO EMTSHEZI I AYAMOYA, NEWLANDS, LOCKSLOY AND WEMBEZ ALEXANDRA STREET INTO TAXI RANK AND RETU	I, INTO MARTIN ROAD, HELLET ROAD,
		HARRY MILLER ROAD, SUBWAY ROAD OADING AND RETURN.	, ALBERT STREET, PHILLIP STREET, ALONG ALEX	(ANDRA STREET INTO TAXI RANK
		HARRY MILLER ROAD, SUBWAY ROAD OADING AND RETURN.	, ALBERT STREET, PHILLIP STREET, ALONG ALEX	(ANDRA STREET INTO TAXI RANK
12.11	FROM MHUBHE AND TURN RIGH TURN LEFT INT FROM MHUBHE	HT INTO P29 NTABAMHLOPHE ROAD, O O ALEXANDRA STREET INTO TAXI RAN NI ALONG P17, DALTON, LOADING AND	D OFFLOADING ALONG THE WAY. PASS GREYST FFLOADING, INTO MARTIN ROAD, HELLET ROAD, < AND RETURN ALONG THE FORWARD ROUTE IN OFFLOADING ALONG THE WAY, PASS GREYSTO TREET, AND TURN LEFT INTO ALEXANDRA STREI	RICHMOND ROAD, CONNOR STREET, AND REVERSE. NE, BLUE HAZE, INTO P29 NTABAMHLOPHE
) HARRY MILLER ROAD, RIGHT INTO SU THE TAXI RANK AND RETURN.	BWAY ROAD, RIGHT INTO ALBERT STREET, LEFT	INTO PHILLIP STREET, INTO ALEXANDRA
	FROM P29. INTO AND RETURN.	D HARY MILLER ROAD, INTO SUBWAY F	OAD, INTO ALBERT STREET INTO PHILLIPS STREE	ET INTO ALEXANDRA STREET INTO TAXI RANK
12.12	2202EN2202EN0	00050205 - MDWEBU TO ESCOURT		
	LOCHSLOY, WE AND RETURN A	MBEZI, INTO MARTIN ROAD, HELLET R LONG THE FORWARD IN REVERSE.	LONG D1382, LEFT INTO P29, PASS EMTSHEZI HIC DAD, RICHMOND ROAD, CONNOR STREET, LEFT I	
12.13		00050206 - PHAPHAKHULU TO ESCOUR		
	LOADING AND (OFFLOADING AND TURN RIGHT INTO R	SAGITTARIUS AVENUE, PHAPHAKHULU INTO R74 '4, INTO R103, INTO LORNE STREET, INTO HARDII NG, LOADING AND RETURN ALONG THE FORWAR	NG STREET AND TURN RIGHT INTO
12.14		00050207 - SHAYAMOYA TO ESCOURT.		
	LOADING AND O	OFFLOADING, PASS SHAYAMOYA, NEW	TO BOSHI, INTO SHAYAMOYA A, INTO SHAYAMOY ILANDS, LOCHSLOY, WEMBEZI, OFFLOADING ONL ROAD, CONNOR STREET, INTO ALEXANDRA STRE IN REVERSE.	_Y,
	ALTERNATIVE F	ROUTE		
	RETURN ALONO	G THE FORWARD ROUTE IN REVERSE.	, ALBERT STREET, ALONG ALEXANDRA STREET I	NTO THE TAXI RANK AND
		AND PICKING UP PASSENGERS:		
	STREET INTO 2.NARROWTEX	INTO LOSKOP ROAD. TO BROOMCLIFFE ROAD. TO BANK ROAD.	T INTO ALEXANDRA	

		transport Department: Transport Province of KwaZulu-Natal	LG	AZETTE KZNG47-2024-FEB GION: ALL		
12.15	FROM APPROVE SCHOOL, INTO HELLET ROAD, F	P29, NTABAMHLOPHE ROAD, OFFLOADING O	VIHLUNGWINI SCHOOL, A 1416, LOADING AND OF NLY PASS SHAYAMOYA, NEWLANDS, LOCKSLOY RN LEFT INTO ALEXANDRA STREET INTO THE TA	, WEMBEZI INTO A MARTIN ROAD,		
	ALTERNATIVE FROM P29 INTO AND RETURN.	HARRY MILLER ROAD, SUBWAY ROAD, ALB	RT STREET ALONG ALEXANDRA STREET, INTO 1	THE TAXI RANK, OFFLOADING, LOADING		
12.16	2202EN2202EN0	0050210 - SOBABILI TO ESCOURT				
FROM APPROVED TAXI RANK IN SOBABILI, INTO AND ALONG D1241, LEFT INTO P29 NTABAMHLOPHE ROAD LOADING AND EMTSHEZI HIGH SCHOOL, SHAYAMOYA, NEWLANDS, LOCHSLOY, WEMBEZI INTO MARTIN ROAD, HELLET ROAD, RICHMOND ROAD, CONNOR STREET, TURN LEFT INTO ALEXANDRA STREET INTO THE TAXI RANK AND RETURN AL IN REVERSE.						
	ALTRERANTIVE ROUTE					
	FROM P29 INTO HARRY MILLER ROAD, SUBWAY ROAD, ALBERT STREET, PHILLIP STREET ALONG ALEXANDRA STREET INTO THE TAXI RANK AND RETURN.					
	SETTING DOWN	AND PICKING UP PASSENGERS:				
	STREET INTO 1 2.NARROWTEX I	INTO LOSKOP ROAD. "O BROOMCLIFFE ROAD. "O BANK ROAD.	ALEXANDRA			
12.17	FROM APPROVE WAY. UP TO WE		TURN LEFT INTO P29 NTABAMHLOPHE ROAD LO ROAD, HELLET ROAD, RICHMOND ROAD, CONNO D ROUTE IN REVERSE.			
12.18	FROM APPROVE STREET, LEFT IN ROAD, PROCEEI REVERSE ROUT ALTERNATIVE B FROM KHWEZI U STRAIGHT TILL I	NTO ALBERT STREET DROP/PICK ALONG LEI D STRAIGHT THEN RIGHT UNNAMED ROAD 1 'ES TO ESTCOURT TAXI RANK. ACKWARD ROUTE: JNNMAED ROADS WITH PASSENGERS INTO	ERS TURN RIGHT INTO ALEXANDRA STREET CRO T LORNE STREET CROSSING THE BRIDGE DROF O KHWEZI DROPPING OFF PASSENGERS AND PI LEFT KEMPS ROAD, TURN RIGHT R103 CROSSING HT PHILIP STREET THEN RIGHT INTO APPROVED	P/PICK PROCEED, TURN LEFT KEMPS ICKING UP PASSENGERS ALONG ROAD IN G THE BRIDGE BECOMES LORNE STREET		

2	Department:				
2	Transport		LGKZNG47-2024-FEB		
	Province of KwaZulu-Natal		REGION: ALL		
1)	Application Number: APP0170357	2)	Gazette Number: LGKZNG47-2024-FEB		
3)	Applicant: AP NHLANGULELA ID NO. 6103240739082 Association: NAZARETH TAXI ASSOCIATION	4)	Applicant Address: 22 BLOSE AVENUE NAZARETH PINETOWN		
5)	Existing Licence Holder: PB NHLANGULELA ID NO. 6412235725083	6)	3610 Existing Licence Holder Address: 22 BLOSE AVENUE NAZERETH KWAZULU-NATAL		
		-	3610		
7)	Type of application: DECEASED TRANSFER	8)	Operating Licence Number: LGKZN1503002296		
9) 11)	Vehicle Type: MINIBUS Region: DURBAN WEST	10)	1 X 15 (SEATED) + 0 (STANDING)		
12.2	INTO VOORTREKKER STREET, RIGHT INTO MARIANHILL ROAD, RIGHT INTO FORRESTER ROAD, LEFT INTO CROMPTON STREET, LEFT INTO DALES AVENUE, INTO PINETOWN RANK IN THE VICINITY OF MOODIE, HILL AND ANDERSON ROAD. 2.1 PINETOWN TO NAZARETH AND ISLAND VIA ASHLEY RETURN ROUTE 1 FROM PINETOWN TAXI RANK, INTO DALES AVENUE, RIGHT INTO CROMPTON STREET, RIGHT INTO FORREST ROAD, LEFT INTO MARIANHILL ROAD, LEFT INTO VOORTREKKER STREET, INTO PROMET SCHOOL AND RETURN ALONG VOORTREKKER STREET, LEFT INTO MARIANHILL ROAD, LEFT INTO VOORTREKKER STREET, INTO PROMET SCHOOL AND RETURN ALONG VOORTREKKER STREET, LEFT INTO MARIANHILL ROAD, LEFT INTO RICHMOND ROAD (M1), LEFT INTO SEVENTH AVENUE, RIGHT INTO ADAMS ROAD, RIGHT INTO MARIAN RIDGE DRIVE, LEFT INTO HOLZNER ROAD, RIGHT INTO RUDLOFF ROAD, AND PROCEED TO ISLAND. RETURN ROUTE 2 FROM PINETOWN TAXI RANK, INTO DALES AVENUE, RIGHT INTO CROMPTON STREET, INTO CAVERSHAM, RIGHT INTO MARIAN RIDGE DRIVE, LEFT INTO AZALEA ROAD, RIGHT INTO JAMES HERBERT ROAD, LEFT INTO MARIAN RIDGE DRIVE, LEFT INTO MARIAN RIDGE DRIVE, LEFT INTO AZALEA ROAD, RIGHT INTO JAMES HERBERT ROAD, LEFT INTO MARIAN RIDGE DRIVE, LEFT INTO HOLZNER ROAD, RIGHT INTO VOLOFF ROA LEFT INTO STREICHER PLACE, LEFT INTO PFANNER ROAD, RIGHT INTO SAUTER DRIVE, RIGHT INTO JAMES HERBERT DRIVE, RIGHT INTO ACACIA ROAD, INTO WILSON ROAD AND PROCEED TO NAZARETH. RETURN ROUTE 3 FROM PINETOWN TAXI RANK, INTO DALES AVENUE, RIGHT INTO CROMPTON STREET, INTO CAVERSHAM, LEFT INTO WINSTON CHURCHILL DRIVE, RIGHT INTO MERRIFIELD ROAD, LEFT INTO JELICO STREET, RIGHT INTO BLENHEIM ROAD, INTO WILSON ROAD, VIA TRAFALGAR CIRCLE, MOSLEY PARK, BACK ALONG BRENT ROAD, LEFT INTO JELICO STREET, RIGHT INTO MERRIFIELD ROAD, VIA TRAFALGAR CIRCLE, MOSLEY PARK, BACK ALONG BRENT ROAD, LEFT INTO JELINE, RIGHT INTO WILSON DRIVE, ADD PROCEED TO NAZARETH.				
	2206R72206R400047681 - NAZARETH TO WESTMEAD AND RETURN: FROM NAZARETH INTO WILSON DRIVE, LEFT INTO ACACIA ROAD, INTO MARIAN RIDGE DRIVE, RIGHT INTO ADAMS ROAD, LEFT INTO SEVENTH AVENUE, RIGHT INTO RICHMOND ROAD (MI), LEFT INTO WESTMEAD ROAD, RIGHT INTO CIRCUIT ROAD, RIGHT INTO LARK ROAD, LEFT INTO ALEXANDER ROAD, LEFT INTO TAFFORD ROAD, LEFT INTO HILLCLIMB ROAD, RIGHT INTO MONZA ROAD, RIGHT INTO MONTE CARLO ROAD, RIGHT INTO LEEUKOP ROAD, RIGHT INTO GODWOOD ROAD, INTO HILLCLIMB ROAD, INTO TRAFFORD ROAD, LEFT INTO GILLITS ROAD, RIGHT INTO RICHMOND ROAD, LEFT INTO SEVENTH AVENUE, RIGHT INTO ADAMS ROAD, LEFT INTO MARIAN RIDGE DRIVE, INTO ACACIA ROAD, RIGHT INTO WILSON DRIVE, AND PROCEED TO NAZARETH.				
12.3	2206R72206PA00047682 - NAZARETH TO NEW GERMANY VIA PINESIDE AND RETURN: (AMENDMENTS) FROM NAZARETH INTO WILSON DRIVE, LEFT INTO FRARA DRIVE, LEFT INTO LESTER ROAD, RIGHT INTO MARITZ ROAD, RIGHT INTO CAVERSHAM, INTO CROMPTON STREET - RIGHT INTO OLD MAIN ROAD, LEFT INTO ESCOM ROAD, RIGHT INTO CHALSEA AVENUE, LEFT INTO REGENT STREET, LEFT INTO SHEPSTONE ROAD, RIGHT INTO CROMPTON STREET ALTERNATIVE: LEFT INTO SHEPSTONE ROAD, RIGHT INTO REGENT STREET, RIGHT INTO CHALSEA AVENUE, LEFT INTO ESCOM ROAD, RIGHT INTO OLD MAIN ROAD, LEFT INTO CROMPTON STREET - INTO CAVERSHAM, LEFT INTO MARITZ ROAD, LEFT INTO LESTER ROAD, RIGHT INTO FRARA DRIVE RIGHT INTO WILSON DRIVE, INTO NAZARETH.				
	2206R72206LS00047679 - NAZARETH TO DURBAN				
12.4	2200R72200L300047079 - NAZARETTTO DORBAN				

		transport Department: Transport Province of KwaZulu-Natal		GAZETTE LGKZNG47-2024-FEB REGION: ALL		
1)	Application Nun	ber: APP0170502	2)	Gazette Number: LGKZNG47-2024-FEB		
3)	Applicant: SW T ID NO. 45110154 Association: SIZ		4)	Applicant Address: P.O BOX 1677 NEWCASTLE 2940		
5)	Existing Licence ID NO. 59091354	9 Holder: A.M SIMELANE 91089	6)	Existing Licence Holder Address: P O BOX 14013 MADADENI KWAZULU-NATAL 2951		
7)	Type of applicat	ion: NORMAL TRANSFER	8)	Operating Licence Number: LGKZN0103000829		
9)	Vehicle Type: M		10)	1 X 22 (SEATED) + 0 (STANDING)		
11)	Region: AMAJUI					
12.1	SIZWE TAXI RAN WITH N11,TURN	RIGHT P483 ROAD, TURN RIGHT TO R34 R	OAD, TURN LEFT AT BLLO	MARRCHISON STREET, RIGHT INTO ALLEN STREET CONTINUE D RIVER TO R34 ROAD INTO VRYHEID JOIN KERK STREET UP TO N: PASSENGER TO BE PICKED AND DROPPED OF AT BLOOD RIVER		
12.2	FROM OSIZWEN		HIP ALL SECTIONS USING	AUTHORISED PUBLIC ROAD TRANSPORT TO JOIN P483 AT		
12.3		U,KHUZANI THEN TURN RIGHT AT TEKU T 0047492 - OSIZWENI TO NEWCASTLE - MA				
	ALL SECTION AT	OSIZWENI TOWNSHIP TO JOIN P483 AT J	ACKALSPAN PASSING EM	POMPINI TEKU,KHUZANI THEN TURN RIGHT TO JOIN BR2 INTO SPORT ROUTE VIA MADADENI SHOPPING CENTER,AMAJUBA		
12.4	2202BQ2202BQ00047493 - OSIZWENI TO NEWCASTLE OSIZWENI TO NEWCASTLE AND RETURN FROM OSIZWENI SECTION A, D&F VIA TOP RANK, WARD FIVE TOWARDS EMPOMPINI AND JOIN MAIN ROAD P483 JOIN N11 TURN RIGHT INTO ALLEN STREET TURN LEFT INTO KIRKLANDS STREET, TURN INTO VOORTREKKER STREET INTO NEWCASTLE TAXI RANK. RETURN: SAME AS FORWARD ROUTE RESTRICTION: NO RESTRICTION TO AND FROM B. FROM OSIZWENI SECTION C, D & F PASS MAKHANYA EMAFOUR, JAKKALSPAN AND JOIN P483 TURN N11, TURN RIGHT INTO ALLEN STREET LEFT INTO KIRKLAND STREET, TURN RIGHT INTO VOORTREKKER STREET INTO NEWCASTLE TAXI RANK. RETURN: SAME AS FORWARD RIGHT INTO VOORTREKKER STREET INTO NEWCASTLE TAXI RANK. RETURN: SAME AS FORWARD ROUTE RESTRICTION: NO RESTRICTION TO AND FROM C. FROM OSIZWENI SECTION C, D & F EMATHANGINI, EMAROMENI, ESITOLO, ESIMBOMVINI, XOLANI TOWARDS EMPOMPINI AND JOIN P483, TURN RIGHT INTO HARDWICK STREET, LEFT INTO HARDING STREET, RIGHT INTO ALLEN STREET, LEFT INTO SUTHERLAND, TURN RIGHT INTO VOORTREKKER STREET INTO NEWCASTLE TAXI RANK. RETURN: SAME AS FORWARD ROUTE RESTRICTION TO AND FROM D.FROM OSIZWENI SECTION C, D & F PASS MALZANI, MANZANA , AND JOIN P483, TURN RIGHT INTO ASIPHEPE ROAD, ALBERT WESSELS ROAD, TURN RIGHT INTO HARDWICK STREET, LEFT INTO MURCHISON STREET, TURN RIGHT INTO VOORTREKKER STREET INTO NEWCASTLE TAXI RANK. RETURN: SAME AS FORWARD ROUTE RESTRICTION TO AND FROM D.FROM OSIZWENI SECTION C, D & F PASS KHUZANI, MANZANA , AND JOIN P483, TURN RIGHT INTO ASIPHEPE ROAD, ALBERT WESSELS ROAD, TURN RIGHT INTO HARDWICK STREET, LEFT INTO MURCHISON STREET, TURN RIGHT INTO ALBERT WESSELS STREET INTO NEWCASTLE TAXI RANK. RETURN: SAME AS FORWARD ROUTE RESTRICTION: NO RESTRICTION TO AND FROM E. FROM MNDOZO VIA DICKS, JOIN P483, TURN RIGHT INTO ASIPHEPHE ROAD, INTO ALBERT WESSELS STREET, TURN RIGHT INTO FARRADAY STREET, RIGHT INTO HARDWICK STREET, LEFT INTO MURCHISON STREET, TURN RIGHT INTO OVOORTREKKER STREET INTO NEWCASTLE TAXI RANK RETURN: SAME AS FORWARD ROUTE RESTRICTION: NO RESTRICTION TO AND FROM					
	FROM NEWCAS P354T,INTO N11			KIRKLAND STREET, TURN LEFT INTO ALLEN STREET, INTO R WITH N11 ROAD TO ERMELO WITH KERK STREET AND TURN		
12.6	FROM NEWCAS SURBURBS, TUP ENTER P41(R34) PP523(R34) VAI-	2202BQ202BQ00047495 - NEWCASTLE TO EMPANGENI FROM NEWCASTLE TAXI RANK, INTO VOORTREKKER STREET, TURN LEFT TO KIRKLAND STREET, TURN RIGHT TO ALLEN STREET VIA ARBOR PARK SURBURBS, TURN LEFT INTO N11 ROAD, TURN RIGHT TO P486 VIA BLAUCHBOSCH TO UTRECHT, TURN RIGHT TO UTRECHT ROAD, INTERSECTION ENTER P41(R34), TURN LEFT AT BLOOD RIVER ON P41(R33) AND R34 VIA STILWATER BP GARAGE TO VRYHEID, TURN RIGHT AT CROSS ROADS TO PP523(R34) VAI-VRYHEID, PASS MELMOTH, TURN LEFT TO ENKWALINI NDUNDULU AREA,INTO P47(R34) INTO EMPANGENI MAIN ROAD,TURN RIGHT AT BOXER SHOPPING CENTRE 'AT XAXI RANK EMPANGENI.				
12.7	FROM NEWCAS TURN RIGHT TO UTRECHT ROAD RIGHT AT CROS	2020B02002H000047496 - NEWCASTLE TO PONGOLA FROM NEWCASTLE TAXI RANK, PROCEED STRAIGHT ACROSS TERMINUS STREET, INTO VOORTEKKER STREET, TURN LEFT TO KIRKLAND STREET, TURN RIGHT TO ALLEN STREET, VIA ARBOR PARK SURBURB, TURN LEFT TO N11 TURN RIGHT TO P486, VIA OSIZWENI TO UTRECHT, TURN RIGHT TO UTRECHT ROAD INTERSECTION ENTER P41(R34), TURN LEFT AT BLOOD RIVER INTERSECTION INTO P34-3(R33), VIA STILLWATER BP GARAGE, TURN RIGHT AT CROSS ROAD BEFORE VRYHEID INTO P523(R33) VIA BHEKUZULU TOWNSHIP INTO P46(R69), VIA LOUWSBURG, TURN LEFT AT ROASD INTERSECTION INTO P52-3 (R66), VIA MAGUDU, TURN LEFT TO NE INTO PONGOLA TAXI RANK.				
12.8	FROM NEWCAS UNTIL PIENAAR PASS GREYLING RIGHT TO DEVIL RETURN JOUNE DEPART FROM	STREET, TURN LEFT TO ALLEN STREET, STRAD, BALFOUR, TURN RIGHT INTO N3, LIERS, TURN LEFT INTO WANDERERS, IN Y ARK CITY RANK, DEVILLIERS STREET, TUF	EET, LEFT TO KIRKLAND S FURN LEFT TO N11 TO R23 TURN INTO M2, OFF TO H TO PARK CITY RANK. RN LEFT HARRISON STREI	TREET, TURN LEFT TO ALLEN STREET, TURN LEFT TO N11 TO R23 UNTIL PIENAAR STREET IN VOLKRUST TURN LEFT INTO R23, ARROW, INTO ANDERSON, TURN RIGHT TO RISSIK STREET, TURN		
12.9	2202BQ2202BQ0 FROM NEWCAS		BURG EET TURN LEFT INTO MAR	E. CHISON STREET RIGHT INTO ALLEN STREET, TURN LEFT INTO N11 TOWARDS STILL WATER, FROM STILL WATER TURN LEFT INTO		

and the second

		transport	GAZETTE
22		Department:	LGKZNG47-2024-FEB
		Transport	REGION: ALL
	Suite	Province of KwaZulu-Natal	
12.10	FROM NEWCAS N11,TURN RIGH	IT TO JOIN P483, TURN RIGHT R34, TURN LEF	T, TURN LEFT INTO MARCHISON STREET, RIGHT INTO ALLEN STREET, TURN LEFT INTO T AT BLOOD RIVER TO R34 TOWARDS STILL WATER CONTINUE TOWARDS VRYHEID AND URN OFF PROCEED UNTIL ULUNDI TAXI RANK AND RETURN ALONG THE SAME ROUTE.
12.11	(A) FROM OSIZY TURN OFF MND CITY EMADALEI RESTRICTION: I (B) FROM OSIZY EITHER WHITE RESTRICTION: I (C) FROM OSIZY	IOZO SCHOOL KHUMALO STAND, ESITESHIN NI TO UTRECHT TAXI RANK. ME AS FORWARD ROUTE. NO RESTRICTION TO AND FROM. WENI SECTION VIA MAKHANYA,EMA FOUR P. CITY OR EMADELENI UNTIL UTRECHT TAXI F AS FORWARD ROUTE. NO RESTRICTION TO AND FROM. WENI C, D &E VIA TOP RANK.EMATHANGINI,E	2DS EMPOMPINI JOIN P483 ROAD VIA KUBEKA STAND ESHLAHLENI JACKALASPAN, DICKS I, RAUTMANS DAIRY STOP, ZIMBUTHU AREA STOP, KWACELE STOP VIA EITHER WHITE 483 ROAD VIA ENYONINI STOP,EMASANGWENI STOP DICKS BUS STOP,ZIMBUTB AREA VIA VANK. EMAROMENI ESITOLO ESIBOMVU XOLANI TOWARDS EMPOMPINI VIA P483 ROAD TO DICK
	RETURN: SAME RESTRICTION: I (D)FROM OSIZW AREA,KWACELE RETURN:SAME	IOZO BUS STOP TO MADELENI UNTIL UTREC AS FORWARD ROUTE. NO RESTRICTION TO AND FROM. VENI SECTION C,D &E VIA KHUZANI,MANZAN E STOP VIA WHITE CITY OR EMADELENI UNT AS INWARD ROUTE. NO RESTRICTION TO AND FROM.	A & JOIN MAIN ROAD TO P483 DICKS TURN OFF MNDOZO BUS STOP ZIMBUTHU
12.12	FROM NEWCAS ALLEN STREET PASS VUKUZAK	, TURN LEFT TO N11, PASS CHARLESTORM, KHE TOWNSHIP INTO VAN REBECK STREET /	URN RIGHT TO VOORTRKKER STREET, TURN LEFT TO KIRKLAND STREET, TURN LEFT TO INTO LANGSNEK STREET AT VOLKRUST, TURN RIGHT AT DE KOCK STREET INTO R543, IT WAKKERSTROOM, TURN LEFT TO KRUGER STREET INTO R543, PASS DURKERS DORP I TO ZUIDEND STREET, TURN LEFT INTO WESTEND STREET, INTO PIET RETIEF TAXI RANK.
12.13	FROM NEWCAS	00047504 - NEWCASTLE TO DURBAN STLE TAXI RANK VOORTREKKER STREET TU OOIRIVER, PIETERMARITZBURG DROP PASSI	RN TO KIRKLAND STREET, TURN TO ALLEN STREET TURN TO N11, BYPASS LADYSMITH, ENGER AT PINETOWN.
12.14	FROM TAXI RA		ALLEN STREET TO N11, BYPASS DANHAUSER TO DUNDEE TAXI RANK AND RETURN. NO IG UP OR DROPPING OFF EN ROUTE ON RETURN JOURNEY.
12.15	FROM TAXI RAN		N STREET TO N11,TO LADYSMITH TAXI RANK AND RETURN WITH PASSENGER VIA SAME Y, NO PICKING UP OR DROPING OFF EN ROUTE ON RETURN JOURNEY.
12.16	FROM NEWCAS N3 BYPASS MO	0047509 - NEWCASTLE TO PIETERMARITZBU ITLE TAXI INTO VOORTREKKER STREET TUP OIRIVER, HOWICK TO PITERMARITZBURG AU JRNEY, NO PICKING UP OR DROPPING OFF E	IN KIRKLAND STREET, TURN ALLEN STREET TAKE N11 BYPASS LADYSMITH, ESTCOURT TO ND RETURN WITH PASSENGERS VIA SAME ROUTE.NO PICKING UP EN ROUTE ON
12.17	FROM SIZWE TA VOLKRUS UNTIL SPRINGS INTO EN ROUTE ON F	L PIENAAR STREET, THEN LEFT INTO R23 AG	STREET, TURN LEFT INTO KIRKLAND STREET LEFT INTO ALLEN STREET INTO N11 R23 SAIN PASSING GREYLINGSTAD, TURN RIGHT INTO R51 PASSING BALFOUR NIGEL UP TO TAXI AT MODEL TRANSFER CENTRE AND RETURN ON THE SAME ROUTE.NO PICKING UP JOURNEY.
12.18	2202BQ11008Z1	0189152 - NEWCASTLE TO JOHANNESBURG	
	UNTIL PIENAAR GREYLINGSTRA	STREET, TURN LEFT TO ALLEN STREET, TUP	T,LEFT TO KIRKLAND STREET,TURN LEFT TO ALLEN STREET,TURN LEFT TO N11 TO R23 RN LEFTTO N11 TO R23 UNTIL PIENAAR STREET IN VOLKRUST TURN LEFT INTO R23,PASS O M2,OFF TO HARROW,INTO ANDERSON,TURN RIGHT TO RISSIK STREET,TURN RIGHT TO (RANK.
		I PARK CITY RANK, DEVILLIERS STREET, TUP EET, INTO M2 EAST INTO N3 AND THEN CONT	IN LEFT HARRISON STREET, TURN RIGHT INTO COMMISSIONER STREET, TURN LEFT INTO INUE WITH SAME ROUTE NEWCASTLE.
12.19	2100F52100LA1	0189153 - NEWCASTLE TO ULUNDI.	
	N11, TURN RIGH	IT TO JOIN P483, TURN RIGHT R34, TURN LEF	T, TURN LEFT INTO MARCHISON STREET, RIGHT INTO ALLEN STREET, TURN LEFT INTO T AT BLOOD RIVER TO R34 TOWARDS STILL WATER CONTINUE TOWARDS VRYHEID AND URN OFF PROCEED UNTIL ULUNDI TAXI RANK AND RETURN ALONG THE SAME ROUTE.

		transport Department: Transport Province of KwaZulu-Natal		GAZETTE LGKZNG47-2024-FEB REGION: ALL		
1)	Application Nur	nber: APP0170425	2)	Gazette Number: LGKZNG47-2024-FEB		
3)	Applicant: BB Z ID NO. 58012257 Association: DA		4)	Applicant Address: WARD 11 MUDEN OSHIKISHINI AREA MUDEN		
				3230		
5)	Existing Licence ID NO. NOT APP	e Holder: NOT APPLICABLE PLICABLE	6)	Existing Licence Holder Address: NOT APPLICABLE		
7)	Type of applicat	tion: NEW OPERATING LICENCE	8)	Operating Licence Number: LGKZN0403001956		
9)	Vehicle Type: M	IINIBUS	10)	1 X 15 (SEATED) + 0 (STANDING)		
11)	Region: UMGUN	IGUNDLOVU				
12.1	INBOUND: FROM	0049464 - DALTON TO DURBAN // DALTON RANK NO.1 (KPX0051) VIA P503, P63, P4 OM DURBAN VIA N3, OHRTMANN, GREYTOWN, MR				
12.2	INBOUND: FROM	0049469 - NEW HANOVER TO DALTON // NEW HANOVER RANK- MR6 (KPX0050) VIA MR6, F OM DALTON RANK NO.1 (KPX0050) VIA: P156, MR6				
12.3	23800Y2100H300049462 - DALTON TO PIETERMARITZBURG INBOUND FROM: DALTON – RANK NO.1 (KPX0051) VIA P503, P36, MR52, P424, MR6, GREYTOWN, CHURCH, OLD MARKET TO LONGMARKET - ADJACENT CAPITAL CENTRE CAR PARK RANK NO.4, (KPC0083). OUTBOUND: FROM LONGMARKET STREET - ADJACENT CAPITAL CENTRE CAR PARK NO.4 (KPC0083), VIA LONGMARKET, EAST, CHURCH, GREYTOWN, MR6, P424, MR25, P36, P503 TO DALTON RANK NO.4 (KPX0051).					
12.4	2100H32202C710049463 - DALTON TO GREYTOWN INBOUND: FROM GREYTOWN AND JOHANNESBURG VIA P342, P159, MR6, (GREYTOWN - P12, P294, N3) TO GREYTOWN AND JOHANNESBURG. OUTBOUND: FROM GREYTOWN AND JOHANNESBURG VIA (N3, P294, P12 – GREYTOWN) MR6, P159, P342 TO DALTON (KPX0051).					
12.5	2100H321004R1	0049465 - DALTON TO TONGAAT // DALTON RANK NO.1 (KPX0051) VIA P581, P156, M	OUTBOUND: FROM GREYTOWN AND JOHANNESBURG VIA (N3, P294, P12 – GREYTOWN) MR6, P159, P342 TO DALTON (KPX0051). 2100H321004R10049465 - DALTON TO TONGAAT INBOUND: FROM DALTON RANK NO.1 (KPX0051) VIA P581, P156, MR25 (P2-2) TO TONGAAT. OUTBOUND: FROM TONGAAT VIA (P2-2), MR25, P181 TO DALTON RANK NO. 1 (KPX0051).			

		transport Department: Transport Province of KwaZulu-Natal		GAZETTE LGKZNG47-2024-FEB REGION: ALL
1)	Application Nun	nber: APP0170528	2)	Gazette Number: LGKZNG47-2024-FEB
3)	Applicant: SS N ID NO. 70052354 Association: NC	88089	4)	Applicant Address: SC 307 SHENSTONE FARM THORNVILLE 3200
5)	Existing Licence ID NO. NOT APP	• Holder: NOT APPLICABLE LICABLE	6)	Existing Licence Holder Address: NOT APPLICABLE
7)	Type of applicat	ion: NEW OPERATING LICENCE	8)	Operating Licence Number: NOTAVAILABLE
9)	Vehicle Type: M	INIBUS	10)	1 X 15 (SEATED) + 0 (STANDING)
11)	Region: UMGUN	IGUNDLOVU		
12.1	104 LEIEFONTEI START FROM 10 SERVICE STATIC CHILDREN COM 3 CHILDREN CO COME BACK TUI LEFT ON R55 PF ALEXANDRA RO RIGHT WITH PRI TURN LEFT WITH LEARNERS AT M STATION, GO ST AT HAYTHORNE SYRINGA ROAD NORTHDALE HC TURN RIGHT DR RIGHT WITH BOI ROAD TURN LEF REGINA ROAD C STRAIGHT TURN WITH BOMBAY F LEARNERS AT S	DN COME BACK WITH 1218 ROAD, TURN RIGHT TO F BACK TURN LEFT TO R56 ROAD THEN GO STRAIG ME BACK TURN LEFT WITH R56 GO STRAIGHT TURN RN LEFT TO R55 ROAD GO STRAIGHT TURN LEFT TO CCEED TURN RIGHT TO CHAGWE LODGE NO. 78 LE AD, PASS HARRY GWALA STADIUM AND POLICE ST. NCE ALFRED STREET, GO STRAIGHT PASS BOSHOI 4 ECHO ROAD, TURN RIGHT WITH LARCH ROAD TO IOUNTAIN RISE SCHOOL, GO STRAIGHT, TURN LEFT RAIGHT, TURN LEFT WITH SPRINGA ROAD, GO STR SECONDARY SCHOOL, GO STRAIGHT, TURN RIGHT URN RIGHT WITH OTTO'S BLUFF STATION, GO STR SPITAL PASS MOOSA'S WAREHOUSE GO STRAIGHT OP 1 LEARNER AT TPA PRIMARY SCHOOL, GO STR IGANT WITH CHTO'S BLUFF STATION, GO STR IGANT WITH OTTO'S BLUFF STATION, GO STR MBAY ROAD TURN RIGHT WITH HEATHER ROAD D IT WITH REGINA ROAD, GO STRAIGHT WITH REGINA ROP OF 1 LEARNER AT KHARINA SECONDARY SCH IRIGHT WITH BOMBAY ROAD, GO STRAIGHT DROP	556 ROAD GO ST HT TURN LEFT V N LEFT TO SHESI XKE 2 CHILDREN LIEFONTEIN PIC ATION GO STRAI FF STREET, DRC MANNING AVEN I WITH ROYSTOD VIGHT TURN LE TURN LEFT WIT AIGHT TURN LEFT WIT AIGHT TURN LEFT WIT AIGHT WITH AINT CP 1 LEARNER N ROAD, DROP O COL GO STRAIG OF THE 2 LEARN T TURN LEFT WI	N LEFT WITH 1218 ROAD, TAKE 2 CHILDREN AT THORNVILLE RAIGHT TURN LEFT TO ENTOKOZWENI HOUSE NO. 148 PICK UP 2 WITH EGHUDENI TUCK SHOP NO. 5010 SHENSTONE FARM PICK UP 1 HA CARWASH NO. SUB 53 LELIEFONTEIN PICK UP 3 CHILDREN AT THORNVILLE HARDWARE NO. FARM 26, COME BACK TURN K UP 1 CHILD COME BACK TURN RIGHT TO R56 GO STRAIGHT TURN JOINT URN LEFT WITH COMMERCIAL ROAD GO STRAIGHT TURN P1 LEARNER AT PRINCE ALFRED SCHOOL GO STRAIGHT THEN UE, GO STRAIGHT TURN LEFT WITH ROYSTON ROAD DROP 2 N ROAD PASS DR CHOTA MOTALA ROAD TO OTTO'S BLUFF SHT WITH HICKORY ROAD, GO STRAIGHT DROP OF 2 LEARNERS JA ROAD TURN LEFT TURN INTO HICKORY ROAD TURN LEFT WITH FIT WITH DR. CHOTA MOTALA ROAD, GO STRAIGHT PASS TH MYSORE ROAD GO STRAIGHT PASS BP GARAGE GO STRAIGHT TREE ROAD TURN LEFT WITH BALHAMBA WAY GO STRAIGHT TURN A T HEATHER SECONDARY SCHOOL, TURN RIGHT TO BOMBAY F1 LEARNER AT REGINA PRIMARY SCHOOL, GO STRAIGHT WITH SHT WITH REGINA ROAD TURN LEFT WITH SPRINGVALE ROAD GO WITH REGINA ROAD TURN LEFT WITH SILVER ROAD DROP 2

		transport Department: Transport Province of KwaZulu-Natal		GAZETTE LGKZNG47-2024-FEB REGION: ALL
1)	Application Nun	nber: APP0170557	2)	Gazette Number: LGKZNG47-2024-FEB
3)	Applicant: KH M ID NO. 84090306 Association: ZA		4)	Applicant Address: 679 UMKOMAAS 4170
5)	Existing Licence ID NO. NOT APF	9 Holder: NOT APPLICABLE 2LICABLE	6)	Existing Licence Holder Address: NOT APPLICABLE
7)	Type of applicat	ion: NEW OPERATING LICENCE	8)	Operating Licence Number: LGKZN1003001139
9)	Vehicle Type: M	INIBUS	10)	1 X 15 (SEATED) + 0 (STANDING)
11)	Region: UGU-O	GWINI		
12.1	22067A22067A00053166 - KENTERTON TO UMZINTO FROM APPROVED TAXI RANK AT KENTERTON ALONG D595, INTO P729, PASSING THROUGH BHOBHOBAO, MPONDO AND SIJAHILI, INTO AND ALONG R612 TO UMZINTO TAXI RANK AT KENTERTON ALONG D595, INTO P729, PASSING THROUGH BHOBHOBAO, MPONDO AND SIJAHILI, INTO AND ALONG R612 TO UMZINTO TAXI RANK RETURN TO R612, RIGHT INTO R612, AND RETURN TO KENTERTON TAXI RANK ALONG THE FORWARD ROUTE IN REVERSE FROM APPROVED TAXI RANK IN KENTERTON D971, RIGHT INTO R612 TO UMZINTO TAXI RANK AND RETURN ALONG THE FORWARD, ROUTE IN REVERSE FROM APPROVED TAXI RANK AT KENTERTON ALONG D691, INTO R612 TO UMZINTO TAXI RANK AND RETURN ALONG THE, FORWARD ROUTE IN REVERSE FROM APPROVED TAXI RANK AT KENTERTON ALONG D691, INTO R612 TO UMZINTO TAXI RANK AND RETURN ALONG THE, FORWARD ROUTE IN REVERSE			
12.2	20018A22067A00053173 - KENTERTON TO IFAFA GATE FROM APPROVED TAXI RANK AT KENTERTON ALONG D180, PASS THROUGH MBIYANE, KWAMVUMBU AND KWA MHLONGO, TURN INTO D336, PASS THROUGH ENDLINI EBOVU AND ETIYENI (PICK UP AND SETTING DOWN IS SUBJECT TO CONDITION 5), PROCEED ALONG D336, TURN LEFT INTO R612, PROCEED TO IFAFA GATEAPPROVED TAXI RANK, OFF LOAD, LOAD, AND RETURN ALONG THE FORWARD ROUTE IN REVERSE			

		transport Department: Transport Province of KwaZulu-Natal		GAZETTE LGKZNG47-2024-FEB REGION: ALL
1)	Application Nun	nber: APP0170559	2)	Gazette Number: LGKZNG47-2024-FEB
3)	Applicant: SS N ID NO. 83111853 Association: NC	386086	4)	Applicant Address: ALLEN FARM ESKOM NO.1820 3080
5)	Existing Licence ID NO. NOT APF	e Holder: NOT APPLICABLE PLICABLE	6)	Existing Licence Holder Address: NOT APPLICABLE
7)	Type of applicat	ion: NEW OPERATING LICENCE	8)	Operating Licence Number: NOTAVAILABLE
9)	Vehicle Type: M	INIBUS	10)	1 X 15 (SEATED) + 0 (STANDING)
11)	Region: AMAJU	BA		
12.1	HOUSE NO ESK STARTING AT HI DANNHAUSER F ALLEN FARM DA DRIVE STRAIGH STRAIGHT AND ALLEN FARM DA FARM DANNHAU FARM DANNHAUSER F LOCAL ROAD TH PICK UP 3 LEAR LOCAL ROAD TH JOIN R68 TO DU COMBINED SCH ROBOT AND TUI DROP LEARNER STRAIGHT TUR DUNDEE PRIMA DRIVE STRAIGH	PICK UP 1 LEARNER, DRIVE STRAIGHT TURN RIGH INNHAUSER PICK UP 3 LEARNERS, DRIVE STRAIG TO HOUSE NO.ESK 1158 ALLEN FARM DANNHAL TURN RIGHT TO HOUSE NO.ESK 1924 ALLEN FARI NNHAUSER PICK UP 1 LEARNER, DRIVE STRAIGHT ON L ISER PICK UP 1 LEARNER, DRIVE STRAIGHT TO HOUSE INN LEFT DRIVE STRAIGHT STRAIGHT TO HOUSE INN LEFT DRIVE STRAIGHT TO JOIN R33 DANNH- NDEE, TURN LEFT ON THE ROBOT TO JOIN CORN OOL AND DROP 5 LEARNERS, MAKE A U-TURN AN RN RIGHT TO JOID VICTORIA STREET DRIVE STRAI AT TIP TOP TODDLERS PRE SCHOOL, DRIVE STRA I LEFT ON THE ROBOT TO JOIN SMITH STREET DO RY AND DROP 6 LEARNERS, MAKE A U-TURN AN TURN LEFT TO THE DRODFING ZONE AT DUNDE	RIVE STRAIGHT C T DRIVE STRAIGH HT ON LOCAL ROA JSER PICK UP 1 LE W DANNHAUSER P ON LOCAL ROAD OCAL ROAD TURN E NO.ESK 2906 ALL THE RIGHT DRIVE EFT DRIVE STRAIGH AUSER, DRIVE STRAIGH ID DRIVE STRAIGH ID DRIVE STRAIGHT TO NO.97 VI RIVE STRAIGHT TO DRIVE SCHOO	IN LOCAL ROAD TURN LEFT TO HOUSE NO.ESK 1811 ALLEN FARM, TAND TURN LEFT DRIVE STRAIGHT TO HOUSE NO.ESK 1150 AD TURN LEFT DRIVE STRAIGHT PASS CONTAINER TUCKSHOP JARNER, DRIVE STRAIGHT ON LOCAL ROAD TURN LEFT DRIVE TURN LEFT DRIVE STRAIGHT TO HOUSE NO.ESK 2001 TURN LEFT DRIVE STRAIGHT TO HOUSE NO.ESK 2001 TURN LEFT DRIVE STRAIGHT TO HOUSE NO.ESK 2001 RIGHT DRIVE STRAIGHT TO HOUSE NO.ESK 2004 ALLEN RIGHT DRIVE STRAIGHT TO HOUSE NO.ESK 2004 ALLEN STRAIGHT TO HOUSE NO.ESK 704 ALLEN FARM EN FARM DANNHAUSER PICK UP 1 LEARNER, DRIVE STRAIGHT ON S STRAIGHT TO HOUSE NO.ESK 78182 ALLEN FARM DANNHAUSER SHT AND TURN RIGHT DRIVE STRAIGHT TURN RIGHT TO JOIN MAIN AUGHT TURN LEFT DRIVE STRAIGHT ON R33 AND TURN TEFT TO TURN RIGHT DO ROPPING ZONE AT DUNDEE ETHANGENI IT TURN LEFT DO JOIN CORNHILL STREET DRIVE STRAIGHT JUMP CTORIA STREET AND TURN RIGHT TO THE DROPPING ZONE AND TURN AND DRIVE STRAIGHT ON VICTORIA STREET DRIVE NO.60 SMITH STREET TURN LEFT TO THE DROPPING ZONE AND TURN LEFT DRIVE STRAIGHT ON SMITH STREET TURN RIGHT AND LAND DROP 3 LEARNERS. THE SCHOOL GATES AND DROP LEARNERS AT THEIR HOMES.

		transport Department: Transport Province of KwaZulu-Natal		GAZETTE LGKZNG47-2024-FEB REGION: ALL
1)	Application Nun	ber: APP0170563	2)	Gazette Number: LGKZNG47-2024-FEB
3)	Applicant: S CO ID NO. 72091056 Association: NC	90085	4)	Applicant Address: F1878 SECTION 6 MADADENI 2951
5)	Existing Licence ID NO. NOT APP	e Holder: NOT APPLICABLE LICABLE	6)	Existing Licence Holder Address: NOT APPLICABLE
7)	Type of applicat	ion: NEW OPERATING LICENCE	8)	Operating Licence Number: NOTAVAILABLE
9)	Vehicle Type: M	INIBUS	10)	1 X 9 (SEATED) + 0 (STANDING)
11)	Region: AMAJUI	3A		
12.1	HOUSE F1778 SI STARTING AT HI MADADENI TO P PICK UP 1 LEAR STOP SIGN TUR HOUSE R845 TO ON LOCAL STRE STRAIGHT AND. DRIVE STRAIGH TO JOIN MD5 RC STOP SIGN TUR HOUSE D6524 SI LEFT DRIVE STR	ICK UP 1 LEARNER, DRIVE STRAIGHT TO LOCAL STR NER, DRIVE STRAIGHT TURN LEFT ONTO LOCAL STR N RIGHT DRIVE STRAIGHT AND AGAIN TURN LEFT TO PICK UP 1 LEARNER, DRIVE STRAIGHT TO HOUSE RT GAGAIN TURN LEFT DRIVE STRAIGHT TON RIGHT ON T TO LOCAL STREET TURN LEFT DRIVE STRAIGHT TO NAD, DRIVE STRAIGHT TURN LEFT ONTO LOCAL STRE N RIGHT DRIVE STRAIGHT AND AGAIN TURN LEFT TO	TO LOCAL STR EET TURN RIGH EET DRIVE STR IN SECTION 7 IN SECTION 7 IN LEARNER, LOCAL STREET D HOUSE R1346 EET DRIVE STR D SECTION 4 H STRAIGHT TU NI PRIMARY SO	

-

		transport Department: Transport Province of KwaZulu-Natal		GAZETTE LGKZNG47-2024-FEB REGION: ALL
1)	Application Nun	iber: APP0170569	2)	Gazette Number: LGKZNG47-2024-FEB
3)	Applicant: KH M ID NO. 84090306 Association: ZA		4)	Applicant Address: 679 UMKOMAAS 4170
5)	Existing Licence ID NO. NOT APP	Holder: NOT APPLICABLE LICABLE	6)	Existing Licence Holder Address: NOT APPLICABLE
7)	Type of applicat	ion: NEW OPERATING LICENCE	8)	Operating Licence Number: LGKZN1003000564
9) 11)	Vehicle Type: M Region: UGU-O		10)	1 X 15 (SEATED) + 0 (STANDING)
	REVERSE FROM APPROVE REVERSE FROM APPROVE REVERSE FROM APPROVE REVERSE	TAXI RANK RETURN TO R612, RIGHT INTO R612, AI D TAXI RANK IN KENTERTON D971, RIGHT INTO R6 D TAXI RANK AT KENTERTON ALONG D691, INTO R D TAXI RANK AT KENTERTON ALONG D307, INTO R	12 TO UMZINTO	KENTERTON TAXI RANK ALONG THE FORWARD ROUTE IN TAXI RANK AND RETURN ALONG THE FORWARD, ROUTE IN D TAXI RANK AND RETURN ALONG THE, FORWARD ROUTE IN
12.2		053170 - KENTERTON TO HIGHFLATS D TAXI RANK IN KENTERTON, RIGHT INTO AND ALC	ONG R612, TO HI	GHFLATS TAXI RANK AND RETURN ALONG THE FORWARD ROUTE
12.3	FROM APPROVE THROUGH ENDL UP AND SETTING	INI EBOVU AND ETIYENI (PICK	ALONG D336, TU	NE, KWAMVUMBU AND KWA MHLONGO, TURN INTO D336, PASS RN LEFT INTO R612, PROCEED TO IFAFA GATEAPPROVED TAXI
12.4	2. FROM APPRO AND RETURN TO ALONG R102, LE MOORE ROAD, F) R612, LEFT INTO THE R102 AND PROCEED TO THI FT INTO D188, RIGHT INTO N2 AND PROCEED DIRE RIGHT INTO WARWICK AVENUE AND PROCEED TO	E GJ CROOKS HO CT TO DURBAN, RANK 292/4 OFF	JP TO THE R612 TO UMZINTO TAXI RANK (DROPPING OFF ONLY) SPITAL AT SCOTTSBURGH (DROPPING OFF ONLY), PROCEED ALONG THE N2, WHICH BECOMES THE N4 FREEWAY, LEFT INTO WARWICK AVENUE AND RETURN ALONG WARWICK AVENUE, THE M4, RETURN ALONG THE FORWARD ROUTE IN REVERSE.

		transport Department: Transport Province of KwaZulu-Natal		GAZETTE LGKZNG47-2024-FEB REGION: ALL
1)	Application Nun	nber: APP0170571	2)	Gazette Number: LGKZNG47-2024-FEB
3)	Applicant: KH M ID NO. 84090306 Association: ZA		4)	Applicant Address: 679 UMKOMAAS 4170
5)	Existing Licence ID NO. NOT APP	e Holder: NOT APPLICABLE PLICABLE	6)	Existing Licence Holder Address: NOT APPLICABLE
7)	Type of applicat	ion: NEW OPERATING LICENCE	8)	Operating Licence Number: LGKZN1003001070
9)	Vehicle Type: M	INIBUS	10)	1 X 15 (SEATED) + 0 (STANDING)
11)	Region: UGU-O	GWINI		
12.1		0053166 - KENTERTON TO UMZINTO	P729 PASSING TH	IROUGH BHOBHOBAO, MPONDO AND SIJAHILI, INTO AND ALONG
	R612 TO UMZINT		729,1 400110 11	
	FROM UMZINTO REVERSE	TAXI RANK RETURN TO R612, RIGHT INTO R612, A	ND RETURN TO K	KENTERTON TAXI RANK ALONG THE FORWARD ROUTE IN
	FROM APPROVE REVERSE	ED TAXI RANK IN KENTERTON D971, RIGHT INTO R	612 TO UMZINTO	TAXI RANK AND RETURN ALONG THE FORWARD, ROUTE IN
	FROM APPROVE REVERSE	ED TAXI RANK AT KENTERTON ALONG D691, INTO I	R612 TO UMZINTO) TAXI RANK AND RETURN ALONG THE, FORWARD ROUTE IN
	FROM APPROVE REVERSE	ED TAXI RANK AT KENTERTON ALONG D307, INTO I	R612 TO UMZINTO) TAXI RANK AND RETURN ALONG THE, FORWARD ROUTE IN
12.2	20018A22067A00	0053173 - KENTERTON TO IFAFA GATE		
	THROUGH ENDL	INI EBOVU AND ETIYENI (PICK	ALONG D336, TU	NE, KWAMVUMBU AND KWA MHLONGO, TURN INTO D336, PASS RN LEFT INTO R612, PROCEED TO IFAFA GATEAPPROVED TAXI

Į		transport Department: Transport Province of KwaZulu-Natal		GAZETTE LGKZNG47-2024-FEB REGION: ALL
1)	••	nber: APP0170574	2)	Gazette Number: LGKZNG47-2024-FEB
3)	Applicant: KH M ID NO. 84090306 Association: ZA		4)	Applicant Address: 679 UMKOMAAS 4170
5)	Existing Licence ID NO. NOT APP	• Holder: NOT APPLICABLE LICABLE	6)	Existing Licence Holder Address: NOT APPLICABLE
7)	Type of applicat	ion: NEW OPERATING LICENCE	8)	Operating Licence Number: LGKZN1003001131
9)	Vehicle Type: M		10)	1 X 15 (SEATED) + 0 (STANDING)
11)	Region: UGU-OC	GWINI		
12.1		1053965 - FROM ZAKHELE TAXI RANK TO POINT WIT OR SETTING DOWN OF PASSENGERS EN ROUTE.	HIN THE PROVIN	CE OF KZN ONLY.
12.2	22067A22067A00	053166 - KENTERTON TO UMZINTO		
	FROM APPROVE R612 TO UMZINT		729, PASSING TH	ROUGH BHOBHOBAO, MPONDO AND SIJAHILI, INTO AND ALONG
	FROM UMZINTO REVERSE	TAXI RANK RETURN TO R612, RIGHT INTO R612, A	ND RETURN TO K	ENTERTON TAXI RANK ALONG THE FORWARD ROUTE IN
	FROM APPROVE REVERSE	ED TAXI RANK IN KENTERTON D971, RIGHT INTO RE	12 TO UMZINTO T	AXI RANK AND RETURN ALONG THE FORWARD, ROUTE IN
	FROM APPROVE REVERSE	D TAXI RANK AT KENTERTON ALONG D691, INTO F	R612 TO UMZINTO	TAXI RANK AND RETURN ALONG THE, FORWARD ROUTE IN
	REVERSE		R612 TO UMZINTO	TAXI RANK AND RETURN ALONG THE, FORWARD ROUTE IN
12.3	20018A22067A00	053173 - KENTERTON TO IFAFA GATE		
	THROUGH ENDL	INI EBOVU AND ETIYENI (PICK	ALONG D336, TUF	NE, KWAMVUMBU AND KWA MHLONGO, TURN INTO D336, PASS RN LEFT INTO R612, PROCEED TO IFAFA GATEAPPROVED TAXI

		transport		GAZETTE
0		Department:		LGKZNG47-2024-FEB
2		Transport		
	ALL SUN	Province of KwaZulu-Natal		REGION: ALL
1)	Application Nur	mber: APP0170611	2)	Gazette Number: LGKZNG47-2024-FEB
3)	Applicant: TZ S ID NO. 72081555 Association: UN ASSOCIATION		4)	Applicant Address: C 17 INANDA DLAMINI ROAD INANDA NEW TOWN
5)	Existing Licenc ID NO. NOT APF	e Holder: NOT APPLICABLE PLICABLE	6)	4309 Existing Licence Holder Address: NOT APPLICABLE
7)	Type of applicat	tion: NEW OPERATING LICENCE	8)	Operating Licence Number: LGKZN1403001954
9)	Vehicle Type: M	IINIBUS TAXI	, 10)	1 X 9-16 (SEATED) + 0 (STANDING)
11)	Region: GREAT	ER NORTH		. , , , ,
12.1	FROM TAXI RAN M4, INTO NORTI ADDISON DRIVE RETURN ALONG	HWAY, RIGHT INTO BÉACHWAY, LEFT INTO KENSING E, AND CONTINUE TO UMHLANGA ROCKS DRIVE.	TO OLD FORT RO GTON DRIVE, INT DRIVE , INTO NE	DAD, LEFT INTO NMR AVENUE, LEFT INTO STANGER STREET INTO TO NEWPORT AVENUE, INTO WILLIAM CAMPBELL DRIVE, LEFT INTO EWPORT AVENUE, INTO KENSINGTON DRIVE, RIGHT INTO ETURN TO APPROVED RANK.
12.2	FROM AN APPR KENSINGTON D ARMSTRONG A' IN WILLIAM CAN	RIVE, INTO NEWPORT AVENUE, RIGHT INTO AUBRE VENUE, AND PROCEED TO LA-LUCIA RANK, OPPOSI IPBELL DRIVE, LEFT INTO ADDISON DRIVE LEFT INT	Y DRIVE , LEFT I TE LA-LUCIA MA O UMHLANGA R	SURN ROAD, INTO NORTHWAY, LEFT INTO BEACHWAY, LEFT INTO NTO DAVID AVENUE, LEFT INTO BREAMER AVENUE, RIGHT INTO LL FROM LA-LUCIA TAXI RANK INTO ARMSTRONG AVENUE RIGHT OCKS DRIVE, LEFT INTO NORTHWAY, INTO N.M.R AVENUE, INTO ROCEED TO RANK ON MARKET ROAD, RETURN ROUTE SAME AS 1.
12.3	INTO TANAGER PROCEED TO LI AVENUE , INTO ORDINANCE RO	A-LUCIA TAXI RANK, FROM LA LUCIA TAXI RANK INT KENSINGTON DRIVE . RIGHT INTO BEACH WAY . LEF	O ARMSTRONG	T INTO UMHLANGA ROCKS DRIVE, LEFT INTO ADDISON DRIVE , AVENUE , LEFT INTO WILLIAM CAMPBELL DRIVE , INTO NEWPORT WAY , INTO N.M.R AVENUE , INTO WALNUT ROAD , RIGHT INTO MARKET ROAD AND PROCEED TO THE RANK ON CENTENARY
12.4	2206LS2206LS0	0054244 - 4. UMHLANGA VIA LA LUCIA TO DURBAN C	BD.	
	DRIVE, LEFT IN AVENUE AND PI RIGHT INTO AU BLACKBURN RC	TO WILLIAM CAMPBELL DRIVE, RIGHT INTO ARMSTR ROCEED TO LA LUCIA TAXI RANK, BACK INTO ARMS BREY DRIVE, LEFT INTO NEWPORT AVENUE , INTO F	ONG AVENUE A TONG AVENUE , KENSINGTON DF	, RIGHT INTO UMHLANGA ROCKS DRIVE, LEFT INTO ADDISON ND PROCEED TO LA LUCIA TAXI RANK , BACK INTO ARMSTRONG LEFT INTO BREAMAR AVENUE , RIGHT INTO DAVID AVENUE, RIVE, RIGHT INTO BEACHWAY , RIGHT INTO NORTHWAY , INTO IT INTO LEOPOLD STREET , RIGHT INTO WARWICK AVENUE AND
12.5	2206LS2206LS0	0054245 - 5. UMHLANGA VIA REDHILL TO DURBAN CI	BD.	
	NEWLANDS DRI DRIVE , INTO UN	IVE , RIGHT INTO PARK DRIVE, LEFT INTO PROTLANI MHLANGA ROCKS DRIVE , RIGHT INTO NORTHWAY , OPOLD STREET , RIGHT INTO WARWICK AVENUE, IN	D DRIVE , INTO H INTO BLACK BU	O TANAGER WAY , LEFT INTO LAGOON DRIVE4, LEFT INTO HERALD, LEFT INTO CAMPBELL DRIVE, RIGHT INTO HERRWOOD RN ROAD, LEFT INTO NORTH COAST ROAD, INTO UMGENI ROAD, ROAD , TURN RIGHT AND PROCEED TO THE RANK ON
12.6	2206LS2206LS0	0054247 - 6. UMHLANGA VIA SOLDIERS WAY TO CEN	TENARY ROAD	
	LEFT INTO THE	R WAY TO AN APPROVED TAXI RANK IN DURBAN, IN M4 , ALONG THE M4 , INTO STANGER STREET, RIG CENTENARY ROAD, TURN RIGHT AND PROCEED TC	HT INTO ORDAN	AY, RIGHT INTO LAGOON DRIVE, RIGHT INTO LIGHTHOUSE ROADS, ANCE ROAD , INTO LEOPOLD STEET, RIGHT INTO WARWICK CENTENARY ROAD.

1		transport		GAZETTE
2		Department:		LGKZNG47-2024-FEB
2		Transport		
	Statement State	Province of KwaZulu-Natal		REGION: ALL
1)	Application Nur	nber: APP0170613	2)	Gazette Number: LGKZNG47-2024-FEB
3)	Applicant: TZ S ID NO. 72081555 Association: UN ASSOCIATION		4)	Applicant Address: C 17 INANDA INANDA NEW TOWN
				4309
5)	Existing Licenc ID NO. NOT APP	e Holder: NOT APPLICABLE PLICABLE	6)	Existing Licence Holder Address: NOT APPLICABLE
7)	Type of applica	tion: NEW OPERATING LICENCE	8)	Operating Licence Number: LGKZN1403001922
9)	Vehicle Type: N	IINIBUS TAXI	, 10)	1 X 9-16 (SEATED) + 0 (STANDING)
11)	Region: GREAT	ERNORTH		
12.1	FROM TAXI RAN M4, INTO NORT ADDISON DRIVE RETURN ALONG	HWAY, RIGHT INTO BEACHWAY, LEFT INTO KENSING E, AND CONTINUE TO UMHLANGA ROCKS DRIVE.	TON DRIVE, INT DRIVE , INTO NE	DAD, LEFT INTO NMR AVENUE, LEFT INTO STANGER STREET INTO TO NEWPORT AVENUE, INTO WILLIAM CAMPBELL DRIVE, LEFT INTO EWPORT AVENUE, INTO KENSINGTON DRIVE, RIGHT INTO ETURN TO APPROVED RANK.
12.2	FROM AN APPR KENSINGTON D ARMSTRONG A IN WILLIAM CAN	RIVE, INTO NEWPORT AVENUE, RIGHT INTO AUBRÉY VENUE, AND PROCEED TO LA-LUCIA RANK, OPPOSIT IPBELL DRIVE. LEFT INTO ADDISON DRIVE LEFT INTO	' DRIVE , LEFT I E LA-LUCIA MA D UMHLANGA R	BURN ROAD, INTO NORTHWAY, LEFT INTO BEACHWAY, LEFT INTO NTO DAVID AVENUE, LEFT INTO BREAMER AVENUE, RIGHT INTO LL FROM LA-LUCLA TAXI RANK INTO ARMSTRONG AVENUE RIGHT OCKS DRIVE, LEFT INTO NORTHWAY, INTO N.M.R AVENUE, INTO ROCEED TO RANK ON MARKET ROAD, RETURN ROUTE SAME AS 1.
12.3	INTO TANAGER PROCEED TO L AVENUE , INTO ORDINANCE RC	A-LUCIA TAXI RANK, FROM LA LUCIA TAXI RANK INTC KENSINGTON DRIVE . RIGHT INTO BEACH WAY . LEF	ARMSTRONG	T INTO UMHLANGA ROCKS DRIVE, LEFT INTO ADDISON DRIVE , AVENUE , LEFT INTO WILLIAM CAMPBELL DRIVE , INTO NEWPORT WAY , INTO N.M.R AVENUE , INTO WALNUT ROAD , RIGHT INTO MARKET ROAD AND PROCEED TO THE RANK ON CENTENARY
12.4	2206LS2206LS0	0054244 - 4. UMHLANGA VIA LA LUCIA TO DURBAN CE	BD.	
	INTO TANAGER WAY, RIGHT INTO LAGOON DRIVE, RIGHT INTO LIGHTHOUSE ROAD, RIGHT INTO UMHLANGA ROCKS DRIVE, LEFT INTO ADDISON DRIVE, LEFT INTO WILLIAM CAMPBELL DRIVE, RIGHT INTO ARMSTRONG AVENUE AND PROCEED TO LA LUCIA TAXI RANK, BACK INTO ARMSTRONG AVENUE AND PROCEED TO LA LUCIA TAXI RANK, BACK INTO ARMSTONG AVENUE, LEFT INTO BREAMAR AVENUE, RIGHT INTO DAVID AVENUE, RIGHT INTO AUBREY DRIVE, LEFT INTO NEWPORT AVENUE, INTO KENSINGTON DRIVE, RIGHT INTO BEACHWAY, RIGHT INTO NORTHWAY, INTO BLACKBURN ROAD, AND LEFT INTO NORTHCOAST ROAD INTO UMGENI ROAD, RIGHT INTO LEOPOLD STREET, RIGHT INTO WARWICK AVENUE AND PROCEED TO THE RANK IN CENTENARY ROAD.			
12.5	2206LS2206LS0	0054245 - 5. UMHLANGA VIA REDHILL TO DURBAN CB	D.	
	NEWLANDS DRI DRIVE , INTO UI	IVE , RIGHT INTO PARK DRIVE, LEFT INTO PROTLAND MHLANGA ROCKS DRIVE , RIGHT INTO NORTHWAY , I OPOLD STREET , RIGHT INTO WARWICK AVENUE, INT	DRIVE , INTO H NTO BLACK BU	O TANAGER WAY , LEFT INTO LAGOON DRIVE4, LEFT INTO IERALD, LEFT INTO CAMPBELL DRIVE, RIGHT INTO HERRWOOD RN ROAD, LEFT INTO NORTH COAST ROAD, INTO UMGENI ROAD, ROAD , TURN RIGHT AND PROCEED TO THE RANK ON
12.6	2206LS2206LS0	0054247 - 6. UMHLANGA VIA SOLDIERS WAY TO CENT	ENARY ROAD	
	LEFT INTO THE	R WAY TO AN APPROVED TAXI RANK IN DURBAN, INT M4 , ALONG THE M4 , INTO STANGER STREET, RIGH CENTENARY ROAD, TURN RIGHT AND PROCEED TO	T INTO ORDAN	AY, RIGHT INTO LAGOON DRIVE, RIGHT INTO LIGHTHOUSE ROADS, ANCE ROAD , INTO LEOPOLD STEET, RIGHT INTO WARWICK CENTENARY ROAD.

		transport		GAZETTE
Ż		Department:		
4		Transport Province of KwaZulu-Natal		REGION: ALL
1)	Application Nur	nber: APP0170635	2)	Gazette Number: LGKZNG47-2024-FEB
3)	Applicant: MR Z		2) 4)	Applicant Address:
-,	ID NO. 7101015		,	P.O BOX 6092 NEWCASTLE KWAZULU-NATAL 2940
5)	Existing Licenc ID NO. NOT APP	e Holder: NOT APPLICABLE PLICABLE	6)	Existing Licence Holder Address: NOT APPLICABLE
7)	Type of applicat	tion: NEW OPERATING LICENCE	8)	Operating Licence Number: LGKZN0103000449
9)	Vehicle Type: M		10)	1 X 15 (SEATED) + 0 (STANDING)
11)	Region: AMAJU			
12.1		0047716 - OSIZWENI TO NEWCASTLE		
	 (A) OSIZWENI TAXI ASSOCIATION ROUTES TO NEWCASTLE STARTING POINTS 1. FROM SECTION C OSIZWENI (BOB'S SHOPPING COMPLEX). (A) TURN LEFT TO KHUZANI SHOPPING COMPLEX ON THE INTERSECTIONTURN LEFT TO MSOMI, PROCEED AND TURN RIGHT TO MAKHANYA ROAD, PROCEED TILL INTERSECTION AND TURN RIGHT FIVE STAR SHOPPINGCENTRE, TURN LEFT TO XOLANI HIGH SCHOOL ROAD, PROCEED TILLINTERSECTION AND TURN RIGHT TO EMPOMPINI CENTRE THEN TURNLEFT TO (R34) NEWCASTLE ROAD. (B) TURN RIGHT TO LONG HOMES AREA, PROCEED AND TURN LEFT TO TOPRANK, PROCEED UNIL VALLEY CAFE INTERSECTION AND TURN RIGHT POLICE STATION ROAD AND ON THE INTERSECTION TURN LEFT TO (R34) NEWCASTLE ROAD. (C) PROCEED AND TURN LEFT TO EMPOMPINI, TURN LEFT TO TOPRANK, PROCEED TILL MAKHASANA INTERSECTION AND TURN RIGHT RIGHT, PROCEED AND TURN LEFT TO MAKHANYA RIGHT, PROCEED AND TURN LEFT TO MAKINI, TURN LEFT TO (R34) NEWCASTLE ROAD. (C) PROCEED TO OSIZWENI HIGH SCHOOL TURN LEFT TO TOR AND TURN RIGHT TOTOP RANK, PROCEED TILL MAKHASANA INTERSECTION, PROCEED TIL GAGASINI GENERAL DEALER, PHUMLA MQASHI GENERAL DEALER, MAKHASANA GENERAL DEALER PROCEED AND TURN LEFT TO EMPOMPINIAI AND TURN RIGHT TOTOP RANK, PROCEED TILL VALLEY CAFE INTERSECTION, PROCEED TIL GAGASINI GENERAL DEALER, PHUMLA MQASHI GENERAL DEALER, PROCEED AND TURN LEFT TO EMPOMPINIAI AND TURN RIGHT TOTOP RANK, PROCEED TILL VALLEY CAFE INTERSECTION, PROCEED TIL GAGASINI GENERAL DEALER, PROCEED AND TURN LEFT TO EMPOMPINIAI AND TURN RIGHT TOTOP RANK, PROCEED TILL VALLEY CAFE INTERSECTION, PROCEED TIL GAGASINI GENERAL DEALER, ROAD. 			
	TO NEWCASTLE	1		
	TO LADYSMITH RETURN.	ROAD, ALLEN STREET AND TURN LEFT TOKIRKLAND	STREET TURN	L N11 (NATIONAL ROAD)TURN TO LEFT TO N11 THEN TURNRIGHT RIGHT TO VOORTREKKER AND TO TONEWCASTLE TERMINUS AND L INTERSECTION TURN RIGHT TO N11 (NATIONAL ROAD)
	ANDPROCEED 1 ROAD,ALLEN S1 TERMINUS AND	TILL THE LEFT OFF-RAMP TO ALBERT WESSEL DRIVE	ANDPROCEED RKLAND STREE	TO THE THIRD INTERSECTION AND TURN RIGHT TOLADYSMITH ET TURN RIGHT TO VOORTREKKER ROADTO NEWCASTLE
12.2	2100F52100F500	0047717 - NEWCASTLE SUBURBS (EMAKHISINI) TO NEV	WCASTLE	
	POINT NEWCAS DRAKENSBERG TO VON ECK ST INTERSECTION	TLE TERMINUS FROM TERMINUS TURN LEFT TO VOO ROAD INTERSECTION AND TURN RIGHT TO DRAKENS REET, TURN LEFT TO AQUA-MARINE STREET AND TU	RTREKKER RC SBERG ROAD, RN RIGHT TO A STREET INTE	DED AND OFF-LOADED ANYWHERE AT THEIR REQUEST.STARTING IAD AND TURN LEFT TO ALLEN STREET, PROCEED UNTIL PROCEED AND TURN LEFT TO TUGELA DRIVE AND TURN RIGHT IMETHYS STREET TURN RIGHT TO DRAKENSBERG ROAD, ON THE RSECTION AND TURN RIGHT TO MURCHISON ON THE SECOND LE TERMINUS.
12.3	2100F52100F600	0047718 - OSIZWENI TO KWAMDAKANE		
	FROM TOP RANK TO MOVE BETWEEN OSIZWENI AND LEKKERWATER AREA TILL YOU CROSS THE BRIDGE OF NTENDEKA RIVER. CONTINUE AND MOVE BETWEEN MAFAHLAWANE AND (42) OR INVERNESS AREA. PROCEED TILL SKRAAM AREA NEAR RAMLAN STORE AND PROCEED TILL YOU CROSS MBABANE RIVER NEAR SPOOKMILL FARM AND PROCEED TILL SPRINGBOKLAAGTE, PROCEED TILL BLACKBANK PRIMARY SCHOOL, FAIRBREEZE PRIMARY SCHOOL AND KILKEEL PRIMARY SCHOOL, PROCEED TILL ANNIEVALE AREA TILL MDAKANE TERMINUS AND BACK TO OSIZWENI.			
12.4	2100F52100F500	0047719 - OSIZWENI TO NEWCASTLE		
	RÓAD TILL ALBÉ TURN LEFT TO : WESSEL DRIVE NEAR CEMETEF MURCHISON ST VOORTREKKER (B) (I)PROCEED TO LADYSMITH AND RETURN. (II)PROCEED FR PROCEED TILL	ERT WESSEL DRIVE ON THE THIRD INTERSECTION TU STEPHENSON STREET, PROCEED TILL INTERSECTION INTERSECTION, THEN TURN RIGHT TO FARADAY STR RY AND TURN LEFT TO VAN DER BIJLROAD AND TURN REET ON SECOND INTERSECTION TURN RIGHT TO AI ROAD AND PROCEED TILL NEWCASTLE TERMINUS A FROM MATHUKUSA INTERSECTION WITH (R34) NEWCA ROAD, ALLEN STREET AND TURN LEFT TOKIRKLAND OM MATHUKUSA INTERSECTION WITH (R34) NEWCAS THE LEFT OF-RAMP TO ALBERT WESSEL DRIVE AND THEET AND TURN LEFT TO EITHER MURCHISON OR K	IRN RIGHT TO N AND TURN LE EET AND TURN RIGHT TO HAI LLEN STREET / ND RETURN 7 (ASTLEROAD T STREET TURN STLE ROAD TIL PROCEED TO	HT TO NEWCASTLE INDUSTRIAL, PROCEED WITH ASIPHEPHE DIESEL STREET AND TURN RIGHT TO GUTENBERG ROAD AND EFT TO MARCONI DRIVE, PROCEED AND TURN RIGHT TO ALBERT I RIGHT TO INDUSTRIA STREET, PROCEED TILL INTERSECTION ROWICK STREET TURN LEFT TO EITHER HARDING STREET OR NUD TURN LEFT TO KIRKLAND STREET AND TURN RIGHT TO O SIZWENI. ILL N11 (NATIONAL ROAD) TURN LEFT TO N11 THEN TURNRIGHT RIGHT TO VOORTREKKER ROAD AND TO NEWCASTLE TERMINUS L INTERSECTION TURN RIGHT TO N11 (NATIONAL ROAD) AND THE THIRD INTERSECTION AND TURN RIGHT TO LADYSMITH EET, TURN RIGHT TO VOORTREKKER ROAD TO NEWCASTLE
12.5	2100F52100F500 FROM SIZWE TA ALONG LADYSM ALONG KERK S	0047724 - NEWCASTLE TO VRYHEID XI RANK IN NEWCASTLE JOIN VOORTREKKER STREE IITH ROAD,LEFT INTO R23 RIGHT INTO UTRECHT ROA TREET TO THE STATION TAXI RANK IN VRYHEID AND I R AGREEMENT RESTRICTION : BETWEEN NEWCASTLI	D RIGHT INTO RETURN OVER	URCHISON STREET RIGHT INTO ALLEN STREET CONTINUE R34 LEFT AT BLOOD RIVER TO R34 INTO VRYHEID CONTINUE THE SAME ROUTE.TIME TABLE : AS AND WHEN REQUIRED D NO PERSONS WILL BEPICKED UP AND ALSO BETWEEN VRYHEID

		transport Department: Transport Province of KwaZulu-Natal	GAZETTE LGKZNG47-2024-FEB REGION: ALL
12.6	2202BS2100F500	0050319 - OSIZWENI TO NEWCASTLE	
	FROM SECTION	C OSIZWENI (BOB?S SHOPPING COMPLEX).	
	ROUTES		
	PROCEED TILL I INTERSECTION (B) TURN RIGHT TO POLICE STA TURN RIGHT, PF (C) PROCEED TO EGAGASINI GEN	INTERSECTION AND TURN RIGHT TO FIVE STAR SHOPPING AND TURN RIGHT TO EMPOMPINI CENTRE THEN TURN LEI TO LONG HOMES AREA, PROCEED AND TURN LEFT TO TO TION ROAD AND ON THE INTERSECTION TURN LEFT TO (X ROCEED AND TURN LEFT TO EMPOMPINI, TURN LEFT TO (X O SOIZWENI HIGH SCHOOL TURN LEFT AND TURN RIGHT T	DP RANK, PROCEED UNTIL VALLEY CAFÉ INTERSECTION AND TURN RIGHT ARD SIX, ZAMAZAMA, PROCEED TILL MAKHASANA INTERSECTION AND
	TO NEWCASTLE		
	TO LADYSMITH AND RETURN. B) PROCEED FR PROCEED TILL ROAD, ALLEN S TERMINUS AND	ROAD, ALLEN STREET AND TURN LEFT TO KIRKLAND STRI OM MATHUKUSA INTERSECTION WITH (R34) NEWCASTLE THE LEFT OFF-RAMP TO ALBERT WESSEL DRIVE AND PRO	ROAD TILL N11 (NATIONAL ROAD) TURN TO LEFT TO N11 THEN TURN RIGHT EET TURN RIGHT TO VOORTREKKER ROAD AND TO NEWCASTLE TERMINUS ROAD TILL INTERSECTION TURN RIGHT TO N11 (NATIONAL ROAD) AND CEED TO THE THIRD INTERSECTION AND TURN RIGHT TO LADYSMITH AND STREET, TURN RIGHT TO VOORTREKKER ROAD TO NEWCASTLE
12.7	FROM TERMINU OFF-RAMP AND LANGSNEK STR STANDERTON (I AND PROCED) NIGEL, R51 TO S SECOND AVENU, AND TURN RIGH RIGHT TO PAUL AND TURN RIGH AND TURN RIGH STREET AND TU	TURN LEFT TO N11 (NATIONAL ROAD) TO VOLKSRUST (NC EET, VOLKSRUST. PROCEED TILL JOUBERT STREET AND TO PICKING UP OR DROPPING OFF IN STANDERTON). PRO TILL LOMBARD STREET AND TURN LEFT TO R23 TO HEIDE SPRINGS, PROCEED AND TURN LEFT TO N17 AND TURN LE UF UNR NIGHT TO SPRINGS TAXI RANK (DROP OFF ON FO IT TO SECOND STREET AND TURN LEFT TO FOURTH AVEN KRUGER AND TURN LEFT TO MAIN REEF ROAD AND TURN IT TO BENONI STATION TAXI RANK. FROM BENONI STATIO TO LANCASTER ROAD, TURN NIGHT TO BIRMINGHAM RO.	TO KIRKLAND STREET AND TURN LEFT TO ALLEN STREET. PROCEED TILL PICKING UP OR DROPPING OFF IN VOLKRUST). FROM N11 PROCEED TILL TURN LEFT TO DAN PIENAAR STREET AND TURN RIGHT TO R23 TO CCEED TILL BOTHA STREET, STANDERTON. PROCEED TILL HANDEL STREET BERG (NO PICKING UP OR DROPPING OFF IN HEIDELBERG), R42 PAST FT TO R29 TO SPRINGS AND TURN LEFT TO ERMELO ROAD. PROCEED TILL RWARD JOURNEY ONLY). FROM THERE TURN RIGHT TO FIRST STREET UE AND PROCEED TILL R29. PROCEED TILL R51 TO BENONI AND TURN I LEFT TO WILSTEARD AVENUE AND TURN LEFT TO HARPUR EVE STREET N TAXI RANK TURN TO LUTON ROAD AND TURN RIGHT TO LIVERPOOL ROAD AD TURN RIGHT TO LUCOLN STREET TURN LEFT TO COMMISSIONER AIS ROAD AND TURN RIGHT TO R23 TO HEIDELBERG, RETURN VIA SAME UST.

	transport Department: Transport Province of KwaZulu-Natal		GAZETTE LGKZNG47-2024-FEB REGION: ALL
1)	Application Number: APP0170667	2)	Gazette Number: LGKZNG47-2024-FEB
3)	Applicant: ZJ LANGA ID NO. 7910225324089 Association: GRANGE AND WESTGATE TAXI ASSOCIATION	4)	Applicant Address: PO BOX 374 EDENDALE PIETERMARITZBURG 3217
5)	Existing Licence Holder: NOT APPLICABLE ID NO. NOT APPLICABLE	6)	Existing Licence Holder Address: NOT APPLICABLE
7)	Type of application: NEW OPERATING LICENCE	8)	Operating Licence Number: NOTAVAILABLE
9)	Vehicle Type: MINIBUS	10)	1 X 15 (SEATED) + 0 (STANDING)
11)	Region: UMGUNGUNDLOVU		
12.1	KZNNRCBC601NS122655 - Grange Taxi rank to Mkhondeni and return. ROUTE 1: GRANGE TO MKHONDENI FROM GRANGE TAXI RANK IN WHITE ROAD, TURN RIGHT INTO TURNBUL LEFT INTO UNNAMED ROAD, RIGHT INTO CORBETT, JORDAAN ROAD, UN REGGIE HADEBE, TRAVEL FOR 6 KMS TURN RIGHT INTO UNNAMED ROA INTO GLADYS MANZI ROAD, RIGHT INTO OLD FIELD ROAD, LEFT INTO HA RETREAT ROAD, LEFT INTO HALSTED ROAD, LEFT INTO CB DOWNES RO ROAD, ARCHIE GUMEDE DRIVE, RIGHT INTO SKHUMBUZO NGWENYA RO RANK IN WHITE ROAD, PICKING AND DROPPING PASSENGERS ON DESIG	INAMED RO D INTO SH WORTH R DAD, LEFT I DAD, RIGHT	DAD, TOWNING ROAD, RIGHT INTO WHITE ROAD, LEFT INTO ENSTONE FARM, BACK TO REGGIE HADEBE ROAD, TURN RIGHT OAD, RIGHT INTO YARBOROUGH ROAD, LEFT INTO SHORTS NTO GLADYS MANZI INTO BAKEWELL, TURNBULL INTO GRANGE & WESTGATE TAXI

1	2%			0 A 7FTTF		
2		transport		GAZETTE		
1		Department: Transport		LGKZNG47-2024-FEB		
	Summer Sure	Province of KwaZulu-Natal		REGION: ALL		
1)	Application Nun	nber: APP0170670	2)	Gazette Number: LGKZNG47-2024-FEB		
	Applicant: ZF KI		4)	Applicant Address: H911 SENGWAYO ROAD		
		PUMALANGA AND DISTRICT TAXI ASSOCIATION		MPUMALANGA TOWNSHIP HAMMARSDALE		
		e Holder: CF MTHETHWA	6)	3700 Existing Licence Holder Address:		
	ID NO. 58031209	310080		133 ZAKHIWENI ROAD NTSHONGWENI HAMMARSDALE 3700		
7)	Type of applicat	tion: NORMAL TRANSFER	8)	Operating Licence Number: LGKZN1503002903		
- /	Vehicle Type: M		10)	1 X 9 (SEATED) + 0 (STANDING)		
<u> </u>	Region: DURBA					
12.1	INBOUND FROM INTO HARRISMI ALONG MAMLOO APPROVED TAX ROAD, PROCEE	TH R103, ALONG HARRISMITH R103 ROAD, INTO R527 PROCI DT STREET INTO PHUTHADITSHABA CORNER MAMDOI STRE I RANK IN PHUTHADITSHABA, CORNER MAMDOI STREET AN	EED R52 ET AND D MOTE ARRISM	N LEFT INTO DEATE STREET, INTO HARRISMITH ROAD, TURN LEFT 7, TURN LEFT INTO MOMLOOT STREET QWAQWA, PROCEED MOTEBANG STREET TAXI RANK IN QWAQWA OUTBOUND FROM GANG STREET, INTO MAMPOI STREET, TURN RIGHT INTO R527 ITH ROAD R103, PROCEED ALONG HARRISMITH R103, INTO PORT LL STREET TAXI RANK		
12.2	2100BF21001910051115 - LADYSMITH TO BERGVILLE INBOUND: FROM LYELL STREET TAXI RANK, TURN LEFT INTO LYELL STREET, ALONG LYELL STREET, TURN LEFT INTO N11, ALONG N11, TURN RIGHT INTO RE PROCEED ALONG R616, TURN LEFT INTO R74, TURN LEFT INTO KINGSWAY STREET, TURN RIGHT INTO SOUTH STREET, TURN LEFT INTO WEST STREET, ALONG WEST STREET, TURN LEFT INTO APPROVED TAXI RANK IN BERGVILLE OUTBOUND: FROM APPROVED TAXI RANK IN BERGVILLE, INTO HIGH STREET, TURN RIGHT INTO SHAWATT STREET, TURN RIGHT INTO SOUTH STREET, TURN LEFT INTO KINGSWAY STREET, TURN RIGHT INTO R74, TURN RIGHT INTO R616, PROCEED ALONG R616, TURN LEFT INTO R103, TURN LEFT INTO N11, INTO LYELL STREET, TURN RIGHT INTO LYELL STREET TAXI RANK					
12.3	22026D22026D00	0052013 - HARDING TAXI RANK TO WEZA SAWMILL.				
	STREET UNTIL Y		RSECTI	CHING THE INTERSECTION, TURN LEFT INTO LIVINGSTONE ON; TURN RIGHT INTO HAWKINS STREET LEADING TO N2. SAWMILL. OFFLOAD, LOAD AND RETURN ALONG THE FORWARD		
12.4	22065P22065Q0	0052034 - MPUMALANGA TAXI RANK TO CATO RIDGE AND AE	BATOIR	L.		
		ANGA TAXI RANK – MEYIWA MAIN ROAD, TURN LEFT 2011 ST 423 / EDDY HAGAN, DRIVE INTO CATO RIDGE ABBATTOIR TA		URN RIGHT 74095 STREET, TURN LEFT P385 BECOMING R103/P1- CAND RETURN BACK ON THE SAME ROUTE.		
12.5	22065P22065F10	0052033 - MPUMALANGA – CAMPERDOWN.				
		/I MPUMALANGA. 3, P418, CHURCH STREET, VR PLANK SQUARE TO CAMPERE	DOWN T	AXI RANK – ADJACENT TO CAMPERDOWN STATION (KPC 0021).		
	OUTBOUND: FROM CAMPERDOWN TAXI RANK – ADJACENT TO CAMPERDOWN STATION (KPC0021) ROUTE: VR PLANK SQUARE, SHEPSTONE, BISHOP, P418, N3, P385 TO MPUMALANGA.					
12.6	22065P22065P00	0052035 - MPUMALANGA TAXI RANK TO UMLAAS ROAD.				
	P385, TURN LEF			URN LEFT 2011 STREET, TURN RIGHT 74095 STREET, TURN LEFT		
	OUTBOUND: FROM UMLAAS ROAD, R603, N3, MPUMALANGA / INCHANGA / CATO RIDGE OFF-RAMP – JOIN R103, TURN RIGHT GEORGEDALE ROAD, MEYIWA MAIN ROAD.					
12.7			LANGA	TOWNSHIP (ALL SECTIONS INCLUDING EMALANGENI).		
12.7		0052039 - MPUMALANGA TAXI RANK TO ESTCOURT. / MPUMALANGA TAXI RANK, TURN RIGHT TO MEYIWA MAIN	ROAD, G	GEORGEDALE ROAD, JOIN R103,N3, OFF RAMP ESTCOURT,		
		ET, ALEXANDRA STREET TO ESTCOURT TAXI RANK.	0 070			
		OM ESTCOURT TAXI RANK – ALEXANDRA STREET – HARDIN VK JOIN R103, TURN RIGHT GEORGEDALE ROAD – MEYIWA		EET TO R103, JOIN N3 DURBAN, MPUMALANGA, INCHANGA, CATO ROAD TO MPUMALANGA TOWNSHIP (ALL SECTIONS AND		
12.8	22065P22019O10	0052040 - MPUMALANGA TAXI RANK TO MATATIELE.				
	PIETERMARITZE	/I MPUMALANGA TAXI RANK, TURN RIGHT TO MEYIWA ROAD JURG, AND TURN OFF TO R56 UMLAAS ROAD. DND, IXOPO, UMZIMKHULU, KOSTAD TO OFFLOAD MATATIEL				
		OM MATATIELE TAXI RANK, STATION ROAD, MARKET ROAD, S ROAD, CAMPERDOWN, CATO RIDGE GEORGEDALE TO MP				
12.9	22065K2206R400	0052047 - MPUMALANGA TO WESTMEAD.				
	FROM MPUMALANGA TAXI RANK ON MEYIWA MAIN ROAD, TURN LEFT 2011 STREET, TURN RIGHT 74095 STREET, TURN RIGHT P385, TURN RIGHT N3, PASS MARIANHILL TOLL PLAZA, LEFT RICHMOND ROAD, LEFT WESTMEAD ROAD, LEFT ALEXANDER ROAD, RIGHT TRAFFORD ROAD, LEFT RICHMOND ROAD, LEFT SWANFIELD ROAD, LEFT INTO TAXI HOLDING ON COMMERCIAL ROAD AND RETURN BACK ON THE SAME ROUTE TO ALL UNITS WITHIN MPUMALANGA					

		transport Department: Transport Province of KwaZulu-Natal	GAZETTE LGKZNG47-2024-FEB REGION: ALL		
12.10	22065K2206LS00	052048 - MPUMALANGA TAXI RANK TO DL	JRBAN.		
	PASS MARRIANH	HILL TOLL PLAZA, OR N3, LEFT M13, LEFT DRTH, RIGHT INTO BEREA ROAD, INTO WE	I, TURN LEFT 2011 STREET, TURN RIGHT 74095 STREET, TURN RIGHT P385, TURN RIGHT N3, OLD MAIN ROAD PINETOWN, RIGHT STAPLETON ROAD, LEFT M13, LEFT N3, TURN LEFT INTO EST STREET, LEFT TURN RUSSELL STREET AND RANK AT THE INTERSECTION OF RUSSELL		
	ALTERNATIVE R	OUTE.			
	TURN SMITH ST	REET, RIGHT TURN RUSSELL STREET AN	O ALICE STREET, TURN RIGHT INTO GREY STREET, BECOMING BROAD STREET, RIGHT D PROCEED TO RANK AS ABOVE, RETURN TRIP – FROM RANK AT THE INTERSECTION OF BACKWARDS ON THE SAME ROUTE AS THE FORWARD TRIP.		
12.11	22065K22065K00	052050 - CHARTER SERVICE.			
10.10			ROVINCE OF KZN ONLY.NO PICKING UP OR SETTING DOWN OF PASSENGERS EN ROUTE.		
12.12		052032 - MPUMALANGA - PIETERMARITZE			
		I MPUMALANGA, P385, N3, N3/P338 (UMLA KWANA (EAST), BOOM STREET TO BOOM	AS ROAD) INTERCHANGE, N3, MARKET ROAD INTERCHANGE, N3, BHAMBATHA (GREYTOWN), / RETIEF TAXI TERMINAL (KPC0013).		
		DM BOOM / TAXI TERMINAL (KPC0013), BC JANGE, N3, P385.	DOM STREET, MASUKWANA STREET (EAST), ECHO ROAD, ORTHMANN, N3, N3/P338 (UMLAAS		
	ALTERNATIVE -	INBOUND			
			(CAMPERDOWN TAXI RANK KPX0021, VR PLANK SQUARE, SHEPSTONE, BISHOP, P418, N3 / INTERCHANGE, N3, BHAMBATHA (GREYTOWN), CHURCH STREET, MASUKWANA (EAST),		
	P338 (UMLAAS R		(CAMPERDOWN TAXI RANK KPX 0021), VR PLANK SQUARE, SHEPSTONE, BISHOP, P418, N3 / DINTERCHANGE, N3, ARMITAGE, CHATTERTON, BOSHOFF, BOOM STREET, RETIEF STREET,		
	ALTERNATIVE – OUTBOUND,				
		ET, MASUKWANA (EAST), ECHO, ORTHMA STONE, BISHOP, P418, N3, P385.	NN, N3, N3 / P338 (UMLAAS ROAD) INTERCHANGE, P418, CHURCH STREET, VR PLANK		
		ROAD, OFF-RAMP TO MARKET ROAD, ON LONG THIS SECTION OF THE ROUTE IS N	N-RAMP, ONLY OFFLOADING OF PASSENGERS IS PERMITTED. THE LOADING OF OT PERMITTED.		
12.13	22065P22065P00	052043 - MPUMALANGA TO HAMMERSDAI	LE		
	TURN KELY ROA		AIN ROAD, TURN LEFT 2011 STREET, TURN RIGHT 74095 STREET, TURN RIGHT P385, RIGHT ENI INDUSTRIES AND RETURN BACK ON THE SAME ROUTE TO ALL UNITS WITHIN		
12.14	22065P2206RK00	0052046 - MPUMALANGA TAXI RANK TO PI	NETOWN.		
	N3, LEFT M13, P/	ASS EVERTON, MAYTIME STORES, KLOOF	AD, TURN LEFT 2011 STREET, TURN RIGHT 74095 STREET, TURN RIGHT P385, TURN RIGHT F, LEFT TURN OLD MAIN ROAD, RIGHT ANDERSON ROAD, LEFT TURN STANFIELD LANE, ON THE SAME ROUTE TO ALL UNITS WITHIN MPUMALANGA.		
12.15	MPUMALANGA T	AXI RANK TO EMALANGENI			
	SHEZI STREET, I TO P385. PICK A	PICK UP PASSENGERS, RIGHT TO MEYIW. N DROP, RIGHT TO BUCK MAN BOULEVAF	REET PICK UP PASSENGERS, RIGHT TO MEYIWA ROAD, PICK UP PASSENGERS, LEFT TO A STREET, LEFT TO SHEZI MAIN ROAD, PICK AND DROP PASSENGERS, RIGHT TO 74085IGHT RD, PICK AND DROP, RIGHT TO LUBEX ROAD, PICK AND DROP, RIGHT TO SIBISI ROAD, PICK ROP INTO MPUMALANGA TAXI RANK(KWAMCOYI).		
12.16	MPUMALANGA T	AXI RANK TO HILLCREST			
	RIGHT TO MEYIV AND DROP PASS TO P385, PICK U RIGHT TO OLD M	VA ROAD, PICK AND DROP PÁSSENGERS SENGERS, LEFT TO SHEZI STREET, PICK / P PASSENGERS, JOIN N3 (NO PICKING UF	TREET, PICK AND DROP, PASSENGERS, RIGHT TO MEYIWA ROAD, PICK UP PASSENGERS, , LEFT TO SHEZI STREET, PICK AND DROP PASSENGERS, RIGHT TO MEYIWA STREET, PICK AND DROP PASSENGERS, RIGHT TO 74085 STREET, PICK AND DROP PASSENGERS, RIGHT P OF PASSENGERS, LEFT TO M13, OFF-RAMP AND TURN LEFT KASSIER ROAD ROAD(M46), OLD MAIN ROAD, LEFT TO INANDA ROAD, DROP OFF PASSENGERS, TURN RIGHT TO TE.		
12.17	MPUMALANGA T	AXI RANK TO MPUMALANGA MALL			
	SHEZI MAIN ROA	D, PICK UP PASSENGERS, RIGHT TO 740	TREET, PICK UP PASSENGERS, RIGHT TO MEYIWA ROAD, PICK UP PASSENGERS, LEFT TO 95 STREET, PICK UP PASSENGERS, RIGHT TO KUNENE STREET, PICK UP PASSENGERS, ME ROUTE TO MPUMALANGA TAXI RANK (KWAMCOYI)		
12.18		AXI RANK TO MLABA VILLAGE			
	UP PASSENGER	S, RIGHT TO 74095 STREET, PICK AND DR	TREET, PICK UP PASSENGERS, RIGHT TO MEYIWA ROAD, PICK UP TO SHEZI STREET. PICK ROP PASSENGERS, CROSS P385 HEADING MLABA VILLAGE MAIN ROAD, PICK AND DROP ICHOOL TO MPUMALANGA TAXI RANK ON THE SAME ROUTE TO MPUMALANGA TAXI RANK		

-

		transport Department: Transport Province of KwaZulu-Natal		GAZETTE LGKZNG47-2024-FEB REGION: ALL
1)	Application Nun	nber: APP0170519	2)	Gazette Number: LGKZNG47-2024-FEB
3)	Applicant: KH M ID NO. 84090306 Association: ZA		4)	Applicant Address: P.O BOX 679 UMKOMAAS 4170
5)	Existing Licence ID NO. 61020157	e Holder: MS MJWARA 701087	6)	Existing Licence Holder Address: PO BOX 679 UMKOMAAS
				4170
7)	Type of applicat LICENCE	ion: DECEASED TRANSFER AND NEW OPERATING	8)	Operating Licence Number: LGKZN1003001061
9)	Vehicle Type: M	INIBUS	10)	1 X 15 (SEATED) + 0 (STANDING)
11)	Region: UGU-O	GWINI		
12.1	22067A22067A00	0053166 - KENTERTON TO UMZINTO		
	FROM APPROVE R612 TO UMZINT		SSING T	HROUGH BHOBHOBAO, MPONDO AND SIJAHILI, INTO AND ALONG
	FROM UMZINTO REVERSE	TAXI RANK RETURN TO R612, RIGHT INTO R612, AND RETU	JRN TO I	KENTERTON TAXI RANK ALONG THE FORWARD ROUTE IN
	FROM APPROVE REVERSE	ED TAXI RANK IN KENTERTON D971, RIGHT INTO R612 TO UI	MZINTO	TAXI RANK AND RETURN ALONG THE FORWARD, ROUTE IN
	FROM APPROVE REVERSE	ED TAXI RANK AT KENTERTON ALONG D691, INTO R612 TO U	JMZINT	D TAXI RANK AND RETURN ALONG THE, FORWARD ROUTE IN
	FROM APPROVE REVERSE	ED TAXI RANK AT KENTERTON ALONG D307, INTO R612 TO I	JMZINT	D TAXI RANK AND RETURN ALONG THE, FORWARD ROUTE IN
12.2	20018A22067A00	0053170 - KENTERTON TO HIGHFLATS		
	FROM APPROVE	ED TAXI RANK IN KENTERTON, RIGHT INTO AND ALONG R61	2, TO HI	GHFLATS TAXI RANK AND RETURN ALONG THE FORWARD ROUTE
12.3	20018A22067A00	0053173 - KENTERTON TO IFAFA GATE		
	THROUGH ENDL	INI EBOVU AND ETIYENI (PICK	0336, TU	ANE, KWAMVUMBU AND KWA MHLONGO, TURN INTO D336, PASS RN LEFT INTO R612, PROCEED TO IFAFA GATEAPPROVED TAXI
12.4	22067A22067A00	0053169 - KENTERTON TO DURBAN		
	AND RETURN TO ALONG R102, LE MOORE ROAD, F	D R612, LEFT INTO THE R102 AND PROCEED TO THE GJ CR(EFT INTO D188, RIGHT INTO N2 AND PROCEED DIRECT TO D RIGHT INTO WARWICK AVENUE AND PROCEED TO RANK 29	DOKS H URBAN, 2/4 OFF	UP TO THE R612 TO UMZINTO TAXI RANK (DROPPING OFF ONLY) DSPITAL AT SCOTTSBURGH (DROPPING OFF ONLY), PROCEED ALONG THE N2, WHICH BECOMES THE N4 FREEWAY, LEFT INTO WARWICK AVENUE AND RETURN ALONG WARWICK AVENUE, THE M4, RETURN ALONG THE FORWARD ROUTE IN REVERSE.

	transport Department: Transport Province of KwaZulu-Natal		GAZETTE LGKZNG47-2024-FEB REGION: ALL
1)	Application Number: APP0170673	2)	Gazette Number: LGKZNG47-2024-FEB
3)	Applicant: AX MKHIZE ID NO. 7003255896083 Association: GRANGE AND WESTGATE TAXI ASSOCIATION	4)	Applicant Address: 279 THAMBOVILLE GLENWOOD 2 PIETERMARITZBURG 3201
5)	Existing Licence Holder: NOT APPLICABLE ID NO. NOT APPLICABLE	6)	Existing Licence Holder Address: NOT APPLICABLE
7)	Type of application: NEW OPERATING LICENCE	8)	Operating Licence Number: NOTAVAILABLE
9)	Vehicle Type: MINIBUS	10)	1 X 15 (SEATED) + 0 (STANDING)
11)	Region: UMGUNGUNDLOVU		
12.1	KZNNRCBC601NS122655 - Grange Taxi rank to Mkhondeni and return. ROUTE 1: GRANGE TO MKHONDENI FROM GRANGE TAXI RANK IN WHITE ROAD, TURN RIGHT INTO TURNBL LEFT INTO UNNAMED ROAD, RIGHT INTO CORBETT, JORDAAN ROAD, L REGGIE HADEBE, TRAVEL FOR 6 KMS TURN RIGHT INTO UNNAMED RO INTO GLADYS MANZI ROAD, RIGHT INTO OLD FIELD ROAD, LEFT INTO H RETREAT ROAD, LEFT INTO HALSTED ROAD, LEFT INTO CB DOWNES R ROAD, ARCHIE GUMEDE DRIVE, RIGHT INTO SKHUMBUZO NGWENYA R RANK IN WHITE ROAD. PICKING AND DROPPING PASSENGERS ON DES	JNNAMED RO DAD INTO SHI HAWORTH RO ROAD, LEFT II ROAD, RIGHT	DAD, TOWNING ROAD, RIGHT INTO WHITE ROAD, LEFT INTO ENSTONE FARM, BACK TO REGGIE HADEBE ROAD, TURN RIGHT DAD, RIGHT INTO YARBOROUGH ROAD, LEFT INTO SHORTS NTO GLADYS MANZI INTO BAKEWELL, TURNBULL INTO GRANGE & WESTGATE TAXI

		transport Department: Transport Province of KwaZulu-Natal		GAZETTE LGKZNG47-2024-FEB REGION: ALL	
1)	Application Nur	nber: APP0170548	2)	Gazette Number: LGKZNG47-2024-FEB	
3)	Applicant: SC C ID NO. 63030363 Association: M		4)	Applicant Address: PO BOX 46194 HIBBERDENE	
5)	Existing Licenc ID NO. NOT APF	e Holder: NOT APPLICABLE PLICABLE	6)	4220 Existing Licence Holder Address: NOT APPLICABLE	
7)	Type of applicat	tion: NEW OPERATING LICENCE	8)	Operating Licence Number: LGKZN1003001294	
9)	Vehicle Type: M	IINIBUS	10)	1 X 15 (SEATED) + 0 (STANDING)	
11)	Region: UGU-O	GWINI			
12.1	2206LS22067A1	0047684 - MTWALUME TO PORT SHEPSTONE			
	DROP AND PICH STREET ALONG SHEPSTONE TA	(UP THEN TURN LEFT INTO PORT SHEPSTONE OLD MAIN I LEFT TURN INTO REYNOLD STREET ALONG LEFT TURN IN	ROAD AL) HIBBERDENE TURN LEFT INTO HIBBERDENE SPAR TAXI RANK ONG RIGHT TURN INTO BAISLY STREET RIGHT TURN INTO CONNOR SON MANDELA AVENUE ALONG RIGHT TURN INTO PORT	
	-OR-				
		IN ROAD, RIGHT TURN INTO ANGLICAN CHURCH ROAD ALC INE TAXI RANK OR ALONG MARBURGH ROAD INTO FACTO		T TURN INTO NELSON MANDELA AVENUE ALONG RIGHT TURN INTO OP AND PICK BACK INTO PORT SHEPSTONETAXI RANK.	
12.2	2206LS22066V10	0047685 - MTWALUME TO UMZINTO			
	IFAFA BEACH N		FT TURN	IE STATION NO.79,LEFT TURN INTO N2 FREEWAY LEFT TURN INTO I INTO PARK RYNIE UMZINTO 104 ALONG WEST OF PARK RYNIE TO JK.	
	-OR-				
	FROM MTWALUME TAXI RANK LEFT TURN INTO UMZINTO OLD MAIN ROAD ALONG LEFT TURN INTO ESPERANZA MAIN ROAD TO UMZINTO ALONG RIGHT INTO UMZINTO MAIN ROAD ALONG RIGHT TURN INTO UMZINTO MAIN ROAD ALONG RIGHT TURN INTO UMZINTO TAXI RANK OR RIGHT TURN INTO PARK RYNIE OLD MAIN ROAD ALONG SCOTTBURGH HOSPITAL RIGHT TURN INTO SCOTTBURGH HOSPITAL RIGHT TURN INTO SCOTTBURGH HOSPITAL RIGHT TURN INTO SCOTTBURGH MORD OFF OR ALONG PENNINGTON DROP OFF RENISHAW STATION BACK TO UMZINTO TAXI RANK.				
	BACK INTO N2 F	DAD UMZINTO LEFT TURN INTO PARK RYNIE ROAD RIGHT		O N2 FREEWAY ALONG LEFT TURN INTO IFAFA BEACH 84 DROP JME 79 LEFT TURN INTO PORT SHEPSTONE OLD MAIN ROAD	
	-OR-				
	RETURN FROM RANK.	UMZINTO TAXI RANK ALONG MAIN ROAD RIGHT TURN INTO	O HIBBER	RDENE OLD MAIN ROAD ALONG RIGHT TURNS MTWALUME TAXI	
12.3	22064C22063V0	0047687 - MTWALUME TO HIBBERDENE			
		JME TAXI RANK TO HIBBERDENE LEFT TURN INTO UMZINT /AY ALONG LEFT TURN INTO HIBBERDENE SPAR TAXI RAN		AIN ROAD, RIGHT TURN INTO MTWALUME STATION 79 RIGHT TURN	
12.4	22064C22063U0	0047688 - 1.7 FROM MTWALUME TAXI RANK TO UMZUMBE			
	STORE PICK AN			T TURN MSWILILI D946, ALONG RETURN FROM KWAHLONGWA INTO ETSHENI D950 PICK AND DROP ALONG KWAHLONGWA	
	ALONG KWAHLO	O CONNOR STREET ALONG RIGHT TURN TO REYNOLD STF		TONE OLD MAIN ROAD RIGHT TURN INTO BAISLY STREET ALONG ING LEFT TURN TO PORT SHEPSTONE TAXI RANK.	
	RETURN JOURN	IEY ROUTES AS ABOVE. ALL LOCAL ROUTES DROP AND PICK	UPS.		
12.5	22064C21004R1	0049099 - MTWALUME TO DURBAN METRO			
	MOORE ROAD O			NG THE N2, INTO M4 (ALBERT LUTHULI FREEWAY), LEFT INTO AND PROCEED TO AN APPROVED TAXI RANK AT THE CORNER OF	
	FROM AN APPROVED TAXI RANK AT THE CORNER OF WARWICK AVENUE AND CAONGATE ROAD, LEFT INTO WARWICK AVENUE, RIGHT INTO ALICE STREET, RIGHT INTO MARKET ROAD, LEFT INTO MOORE ROAD, INTO M4 (ALBERT LUTHULI FREEWAY) ALONG THE M4, INTO THE M2 AND PROCEED AS DESCRIBED IN 1. TO THE MTWALUME TAXI RANK.				

1		transport Department:	GAZETTE		
YA		Transport	LGKZNG47-2024-FEB		
4	Allowing State	Province of KwaZulu-Natal	REGION: ALL		
12.6	22064C2100HE0	0049100 - MTWALUME TO PORT SHEPSTONE			
	FROM MTWALUME TAXI RANK, ALONG ISIPOFU ROAD TO OLD MAIN ROAD (PORT SHEPSTONE AND HIBBERDENE) LEFT INTO HIBBERDENE SPAR TAXI RANK (DROP AND PICK UP) LEFT INTO PORT SHEPSTONE OLD MAIN ROAD, TURN RIGHT INTO BAISLY STREET, RIGHT INTO CONNOR STREET, LEFT INTO REYNOLD STREET, LEFT INTO NELSON MANDELA AVENUE, RIGHT INTO PORT SHEPSTONE TAXI RANK. OR				
	ALONG MAIN ROAD, RIGHT INTO ANGLICAN CHURCH ROAD, LEFT INTO NELSON MANDELA AVENUE, RIGHT INTO PORT SHEPSTONE TAXI RANK. OR				
	ALONG MARBURGH ROAD INTO INDUSTRIAL AREA, DROP AND PICK AND RETURN INTO PORT SHEPSTONE TAXI RANK ALONG THE SAME ROUTE.				
	RETURN JOURNEY ALONG NELSON MANDELA AVENUE RIGHT INTO REYNOLD STREET, LEFT INTO ACKEN STREET LEFT INTO DURBAN OLD MAIN ROAD TO HIBBERDENE AND INTO ISIPOFU OLD MAIN ROAD TO UMZUMBE MAGESTERIAL DISTRICT COURT AT TURTON INTO MTWALUME TAXI RANK. OR				
	UK LEFT INTO ISIPOFU ROAD TO MABHELENI SHAYA MOYA TAXI RANK, DROP AND PICK UP, AND RETURN TO MTWALUME TAXI RANK. OR				
	FROM MTWALUI	, LEFT INTO CONNOR STREET ALONG RIGHT INTO REYNOLI	ROAD, RIGHT INTO PORT SHEPSTONE OLD MAIN ROAD, RIGHT INTO D STREET INTO PORT SHEPSTONE TAXI RANK AND RETURN ALONG SAME		
12.7	22064C22066V10	049101 - MTWALUME TO UMZINTO			
	INTO IFAFA BEA		O, RIGHT INTO MTWALUME STATION, NO 79, LEFT INTO N2 FREEWAY, LEFT WAY, ALONG N2, LEFT INTO PARK RYNIE AND PROCEED TO UMZINTO I RANK.		
	FROM MTWALUME TAXI RANK LEFT INTO AND ALONG UMZINTO OLD MAIN ROAD, LEFT INTO ESPERANZA MAIN ROAD TO UMZINTO, RIGHT INTO UMZINTO MAIN ROAD AND PROCEED RIGHT INTO UMZINTO TAXI RANK.				
	OR RIGHT INTO PARK RYNIE OLD MAIN ROAD AND PROCEED TO SCOTTBURGH HOSPITAL, RIGHT TURN INTO SCOTTBURGH TAXI RANK, DROP OFF, AND PROCEED ALONG THE SAME ROUTE TO UMZINTO.				
	INTO N2 FREEW	DAD, R104 FROM UMZINTO, LEFT INTO PARK RYNIE ROAD RI	IGHT INTO N2 FREEWAY, LEFT INTO IFAFA BEACH, R84 DROP AND RETURN WEST SIDE OF MTWALUME R79 LEFT INTO PORT SHESPTONE OLD MAIN		
		TAXI RANK ALONG MAIN ROAD RIGHT TURN INTO HIBBERD			

1) Application Number: APP0170536 2) Gazette Number: LGKZNG47-2024-FEE 3) Applicant: JB NGUBANE ID NO. 670211533083 Applicant Address: PO BOX 30713 5) Existing Licence Holder: NOT APPLICABLE ID NO. NOT APPLICABLE 6) Existing Licence Holder Address: NOT APPLICABLE 7) Type of application: NEW OPERATING LICENCE 8) Operating Licence Number: LGKZN040 9) Vehicle Type: MINIBUS TAXI 10) 1 X 9-16 (SEATED) + 0 (STANDING) 11) Region: UMGUNGUNDLOVU 1 X 9-16 (SEATED) + 0 (STANDING) 12.1 2100M92100H310049479 - WARTBURG TO PIETERMARITZBURG 0UTBOUND ROUTE: FROM APPROVED TAXI RANK AT WARTBURG INTO MILL RD. LEFT INTO R614, LEFT INTO R614 TO REIFE ST, RI TO CHURCH ST, LEFT INTO MARKET ST RANK DROP OFF AT MARKET RANK. LEFT INTO LONG MARKET ST, LEFT INTO R614 TO APPROVED TAXI RANK AT WARTBURG. 12.2 2100M921004R10049479 - WARTBURG TO DURBAN VIA HAMMERSDALE AND PINETOWN. 0UTBOUND ROUTE APROVED TAXI RANK AT WARTBURG. 12.2 2100M921004R10049475 - SWAYIMANE TO DURBAN VIA HAMMERSDALE AND PINETOWN. 0UTBOUND ROM: APPROVED TAXI RANK AT SWAYIMANE, LEFT INTO P423 LEFT INTO MAGEL DAM R0 (MR1-3), RIGHT INTO R11 APPROVED TAXI RANK AT SWAYIMANE, LEFT INTO 0LO MAIN RD, RIGHT INTO MODDIE ST, RIGHT INTO R10	
ID NO. 6702115353083 PO BOX 30713 Association: SWAYIMANA TAXI ASSOCIATION ARBORETUM 3900 3900 5) Existing Licence Holder: NOT APPLICABLE 6) ID NO. NOT APPLICABLE 6) 7) Type of application: NEW OPERATING LICENCE 8) Operating Licence Number: LGKZN040 9) Vehicle Type: MINIBUS TAXI 10) 1 X 9-16 (SEATED) + 0 (STANDING) 11) Region: UMGUNQUNDLOVU 121 2100M92100H310049479 - WARTBURG TO PIETERMARITZBURG 0 UDRUND ROUTE: FROM APPROVED TAXI RANK AT WARTBURG INTO MILL RD, LEFT INTO R614, LEFT INTO R33 NTO OLD GRE CHURCH 5T, LEFT NTO MARKET ST RANK DROP OFF AT MARKET RANK, LEFT INTO NAGEL ST, INTO CHURCH ST, INTO CHURCH ST, INTO R33 RIGHT INTO R614 TO APPROVED TAXI RANK AT WARTBURG 12.2 2100M921004R10049475 - SWAYIMANE TO DURBAN VIA HAMMERSDALE AND PINETOWN. 0UTBOUND ROUTE: FROM APROVED TAXI RANK AT WARTBURG 12.2 2100M921004R10049475 - SWAYIMANE TO DURBAN VIA HAMMERSDALE AND PINETOWN. 0UTBOUND ROUTE: APPROVED TAXI RANK AT SWAYIMANE, LEFT INTO P423 LEFT INTO NAGEL DAM RD (MR1-3), RIGHT INTO R11 APPROVED TAXI RANK AT WARTBURG 12.2 2100M921004R10049475 - SWAYIMANE TO DURBAN VIA HAMMERSDALE AND PICKING UP AT HAMMERSDALE. RETURN TO R 103 RK AT MITS TAKE PINETOWN. WESTMEAD OFF FAMP, LEFT INTO OLANI RANK AT HAMKERSDALE. RETURN TO R 103 RK AT MITS TAKE PINETOWN.	
 5) Existing Licence Holder: NOT APPLICABLE 6) Existing Licence Holder Address: NOT APPLICABLE 7) Type of application: NEW OPERATING LICENCE 8) Operating Licence Number: LGKZN040 9) Vehicle Type: MINIBUS TAXI 10) 1 X 9-16 (SEATED) + 0 (STANDING) 11) Region: UMGUNGUNDLOVU 12.1 2100M92100H310049479 - WARTBURG TO PIETERMARITZBURG OUTBOUND ROUTE: FROM APPROVED TAXI RANK AT WARTBURG INTO MILL RD, LEFT INTO R614, LEFT INTO R33 INTO OLD GRE CHURCH ST, LEFT INTO MARKET ST RANK DOP OFF AT MARKET RANK, LEFT INTO LONG MARKET ST, LEFT INTO R33 RIGHT INTO R611 TO APPROVED TAXI RANK AT WARTBURG 12.2 2100M921004R10049475 - SWAYIMANE TO DURBAN VIA HAMMERSDALE AND PINETOWN. OUTBOUND FROM: APPROVED TAXI RANK AT SWAYIMANE, LEFT INTO P423 LEFT INTO NAGEL DAM RD (MR1-3), RIGHT INTO R1 APPROVED TAXI RANK AT HAMMERSDALE DROP OFF PASSENGERS. NO PICKING UP AT HAMMERSDALE. RETURN TO R 103 RIGH ATM M13 TAKE PINETOWN / WESTMEAD OFF RAMP, LEFT INTO OL ANI NRD, RIGHT INTO MODIE ST, RIGHT INTO HILL ST, LEFT APPROVED TAXI RANK AT PINETOWN. DROP OFF ONLY NO PICKING UP AT HAMMERSDALE. RETURN TO R 103 RIGH AT M13 TAKE PINETOWN / WESTMEAD OFF CAMP. LEFT INTO OL MAIN RD, RIGHT INTO MODEL ST, RIGHT INTO HILL ST, LEFT APPROVED TAXI RANK AT PINETOWN. DROP OFF ONLY NO PICKING UP AT HAMMERSDALE. RETURN TO R 103 RIGH AT M13 TAKE PINETOWN / WESTMEAD OFF CAMP. LEFT INTO OLD MAIN RD, RIGHT INTO MODEL ST, RIGHT INTO HILL ST, LEFT APPROVED TAXI RANK AT PINETOWN. DROP OFF ONLY NO PICKING UP AT PINETOWN. INTO CHAPEL ST, RIGHT INTO HILL ST, LEFT APPROVED TAXI RANK AT RINK DURBAN, LEFT INTO OWARWICK AVE, LEFT ONTO N3 NORTHBOUND, TAKE CATO RIDGE OFF 103. LEFT INTO M4, RIGHT INTO P423 TO APPROVED TAXI RANK IN SWAYIMANE. DROP OFF ON ROADS D1017, D457 SWAYIMANE PERMITTED. ALTERNATIVE INBOUND ROUTE: FROM LANCERS RD RANK DURBAN, LEFT INTO WARWICK AVE INTO N3 NORTHBOUND, TAKE OFF RAMP AT GREYTOWN RD PIET R33 RIGHT INTO R614 RIGHT INTO WINDYHILL RD LEFT INTO D599 T	
 9) Vehicle Type: MINIBUS TAXI 10) 1 X 9-16 (SEATED) + 0 (STANDING) 11) Region: UMGUNGUNDLOVU 12.1 2100M92100H310049479 - WARTBURG TO PIETERMARITZBURG OUTBOUND ROUTE: FROM APPROVED TAXI RANK AT WARTBURG INTO MILL RD, LEFT INTO R614, LEFT INTO R33 INTO OLD GRE CHURCH ST, LEFT INTO MARKET ST RANK DOP OFF AT MARKET RANK, LEFT INTO LONG MARKET ST, LEFT INTO RTIEF ST, RI TO CHURCH ST, RANK NO 5 BELOW EAST ST. INBOUND ROUTE: FROM CHURCH ST RANK NO 5 INTO EAST ST, INTO CHURCH ST, RINTO R33 IRIGHT INTO R614 TO APPROVED TAXI RANK AT WARTBURG. 12.2 2100M921004R10049475 - SWAYIMANE TO DURBAN VIA HAMMERSDALE AND PINETOWN. OUTBOUND FROM: APPROVED TAXI RANK AT SWAYIMANE, LEFT INTO P423 LEFT INTO NAGEL DAM RD (MR1-3), RIGHT INTO R1 10 APPROVED TAXI RANK AT MARTBURG. 12.2 2100M921004R10049475 - WAYIMANE TO DURBAN VIA HAMMERSDALE AND PINETOWN. OUTBOUND FROM: APPROVED TAXI RANK AT SWAYIMANE, LEFT INTO P423 LEFT INTO NAGEL DAM RD (MR1-3), RIGHT INTO R1 10 APPROVED TAXI RANK AT HAMMERSDALE DROP OFF PASSENGERS. NO PICKING UP AT HAMMERSDALE. RETURN TO R 103 RIGH TAM13 TAKE PINETOWN. WESTMEAD OFF RAMP, LEFT INTO OLD MAIN RD, RIGHT INTO MODDIE ST, RIGHT INTO HILL ST, LEFT INTO NARKET RD, RIGHT INTO UNIVERSITY AVE, RIGHT INTO CHAPEL ST, RIGHT INTO CROMPTC INTO N3, LEFT INTO MARKET RD, RIGHT INTO UNIVERSITY AVE, RIGHT INTO LANCERS RD TO APPROVED RANK RD RANK. INBOUND FROM: LANCERS RD RANK DURBAN, LEFT INTO WARWICK AVE, LEFT ONTO N3 NORTHBOUND, TAKE CATO RIDGE OFF 103, LEFT INTO NAGEL DAM RD, RIGHT INTO P423 TO APPROVED TAXI RANK AT SWAYIMANE. DROP OFF ON ROADS D1017, D457 SWAYIMANE PERMITTED. ALTERNATIVE INBOUND ROUTE: FROM LANCERS RD RANK DURBAN, LEFT INTO WARWICK AVE LINTO N3 NORTHBOUND, TAKE OFF RAMP AT GREYTOWN RD PIET R33 RIGHT INTO R614 RIGHT INTO WINDYHILL RD LEFT INTO D599 TO APPROVED TAXI RANK AT SWAYIMANE. 12.3 2100M921006510049477 - WARTBURG TO GREYTOWN. OUTBOUND FROM: APPROVED TAXI RANK IN WARTBURG INT	
 11) Region: UMGUNGUNDLOVU 12.1 2100M92100H310049479 - WARTBURG TO PIETERMARITZBURG OUTBOUND ROUTE: FROM APPROVED TAXI RANK AT WARTBURG INTO MILL RD, LEFT INTO R614, LEFT INTO R33 INTO OLD GRE CHURCH ST, LEFT INTO MARKET ST RANK DOP OFF AT MARKET RANK, LEFT INTO LONG MARKET ST, LEFT INTO RETIEF ST, RI TO CHURCH ST RANK NO 5 BELOW EAST ST. INBOUND ROUTE: FROM CHURCH ST RANK NO 5 INTO EAST ST, INTO CHURCH ST, INTO R33 RIGHT INTO R614 TO APPROVED TAXI RANK AT WARTBURG. 12.2 2100M921004R10049475 - SWAYIMANE TO DURBAN VIA HAMMERSDALE AND PINETOWN. OUTBOUND FROM: APPROVED TAXI RANK AT SWAYIMANE, LEFT INTO P423 LEFT INTO NAGEL DAM RD (MR1-3), RIGHT INTO R 11 APPROVED TAXI RANK AT HAMMERSDALE DOP OFF PASSENGERS. NO PICKING UP AT HAMMERSDALE. RETURN TO R 103 RIG AT M13 TAKE PINETOWN / WESTMEAD OFF RAMP, LEFT INTO OLD MAIN RD, RIGHT INTO MODE ST, RIGHT INTO R1 10 APPROVED TAXI RANK AT PINETOWN. DROP OFF ONLY NO PICKING UP AT PINETOWN. INTO CHAPEL ST, RIGHT INTO TO NA RAKET RD, RIGHT INTO NOOD PICKING UP AT PINETOWN. INTO CHAPEL ST, RIGHT INTO TO R1 103 RIG AT M13 TAKE PINETOWN / WESTMEAD OFF RAMP, LEFT INTO OLD MAIN RD, RIGHT INTO MODEL ST, RIGHT INTO TO R1 103 RIG AT M13 TAKE PINETOWN / WESTMEAD OFF FAMP, LEFT INTO OLD WAIN RD, RIGHT INTO MODEL ST, RIGHT INTO TO R1 103 RIG AT M13 TAKE PINETOWN / WESTMEAD OFF FAMP, LEFT INTO OLD WAIN RD, RIGHT INTO CHAPEL ST, RIGHT INTO TO N3, LEFT INTO MAR RIPONED TAXI RANK AT PINETOWN. DROP OFF ON COMPTCUMAN INTO CHAPEL ST, RIGHT INTO MARKET RD, RIGHT INTO MARKET RD, RIGHT INTO ADDEL ST, RIGHT INTO ADDEL ST, RIGHT INTO MARKET RD, RIGHT INTO WARWICK AVE, LEFT ONTO N3 NORTHBOUND, TAKE CATO RIDGE OFF 103, LEFT INTO MAGEL DAM RD, RIGHT INTO P423 TO APPROVED TAXI RANK IN SWAYIMANE. DROP OFF ON ROADS D1017, D457 SWAYIMANE PERMITTED. ALTERNATIVE INBOUND ROUTE: FROM LANCERS RD RANK DURBAN, LEFT INTO WARWICK AVE INTO N3 NORTHBOUND, TAKE OFF RAMP AT GREYTOWN RD PIET R33 RIGHT INTO R3, RIGHT INTO MIDYHILL RD LEFT INTO D599 TO APPROVED	3002356
 12.1 2100M92100H310049479 - WARTBURG TO PIETERMARITZBURG OUTBOUND ROUTE: FROM APPROVED TAXI RANK AT WARTBURG INTO MILL RD, LEFT INTO R614, LEFT INTO R33 INTO OLD GRE CHURCH ST, LEFT INTO MARKET ST RANK DOP OFF AT MARKET RANK, LEFT INTO LONG MARKET ST, LEFT INTO RETIEF ST, RI TO CHURCH ST RANK NO 5 BELOW EAST ST. INBOUND ROUTE: FROM CHURCH ST RANK NO 5 INTO EAST ST, INTO CHURCH ST, INTO R33 RIGHT INTO R614 TO APPROVED TAXI RANK AT WARTBURG. 12.2 2100M921004R10049475 - SWAYIMANE TO DURBAN VIA HAMMERSDALE AND PINETOWN. OUTBOUND FROM: APPROVED TAXI RANK AT SWAYIMANE, LEFT INTO P423 LEFT INTO NAGEL DAM RD (MR1-3), RIGHT INTO R 10 APPROVED TAXI RANK AT HAMMERSDALE DOP OFF PASSENGERS. NO PICKING UP AT HAMMERSDALE. RETURN TO R 103 RIC AT M13 TAKE PINETOWN / WESTMEAD OFF RAMP, LEFT INTO OLD MAIN RD, RIGHT INTO MOODIE ST, RIGHT INTO R1 10 APPROVED TAXI RANK AT HAMMERSDALE RD, PICKING UP AT PINETOWN. INTO CHAPEL ST, RIGHT INTO CROMPTC INTO N3, LEFT INTO MARK AT HAMMERSDALE RD, RIGHT INTO OLD MAIN RD, RIGHT INTO MOODIE ST, RIGHT INTO CROMPTC INTO N3, LEFT INTO MARK AT PINETOWN. DROP OFF ONLY NO PICKING UP AT PINETOWN. INTO CHAPEL ST, RIGHT INTO CROMPTC INTO N3, LEFT INTO MARK AT PINETOWN. INTO CHAPEL ST, RIGHT INTO CROMPTC INTO N3, LEFT INTO MARK AT PINETOWN. DROP OFF ONLY NO PICKING UP AT PINETOWN. INTO CHAPEL ST, RIGHT INTO CROMPTC INTO N3, LEFT INTO MARK AT RD, RIGHT INTO MARKET RD, RIGHT INTO UNIVERSITY AVE, RIGHT INTO ALANCERS RD TO APPROVED RANK RD RANK. INBOUND FROM: LANCERS RD RANK DURBAN, LEFT INTO WARWICK AVE, LEFT ONTO N3 NORTHBOUND, TAKE CATO RIDGE OFF 103, LEFT INTO NAGEL DAM RD, RIGHT INTO P423 TO APPROVED TAXI RANK IN SWAYIMANE. DROP OFF ON ROADS D1017, D457 SWAYIMANE PERMITTED. ALTERNATIVE INBOUND ROUTE: FROM LANCERS RD RANK DURBAN, LEFT INTO WARWICK AVE INTO N3 NORTHBOUND, TAKE OFF RAMP AT GREYTOWN RD PIET R33 RIGHT INTO R014 RIGHT INTO R014, RIGHT INTO NOODSBURG RD, LEFT I R33 RIGHT INTO R014, RIGHT INTO NOODSBURG TO GREYTOWN.<!--</td--><td></td>	
 OUTBOUND ROUTE: FROM APPROVED TAXI RANK AT WARTBURG INTO MILL RD, LEFT INTO R614, LEFT INTO R33 INTO OLD GRE CHURCH ST, LEFT INTO MARKET ST RANK DROP OFF AT MARKET RANK, LEFT INTO LONG MARKET ST, LEFT INTO RETIEF ST, RI TO CHURCH ST RANK NO 5 BELOW EAST ST. INBOUND ROUTE: FROM CHURCH ST RANK NO 5 INTO EAST ST, INTO CHURCH ST, INTO R33 RIGHT INTO R614 TO APPROVED TAXI RANK AT WARTBURG. 12.2 2100M921004R10049475 - SWAYIMANE TO DURBAN VIA HAMMERSDALE AND PINETOWN. OUTBOUND FROM: APPROVED TAXI RANK AT SWAYIMANE, LEFT INTO P423 LEFT INTO NAGEL DAM RD (MR1-3), RIGHT INTO R 10 APPROVED TAXI RANK AT HAMMERSDALE DOP OFF PASSENGERS. NO PICKING UP AT HAMMERSDALE. RETURN TO R 103 RIG AT M13 TAKE PINETOWN / WESTMEAD OFF RAMP, LEFT INTO OLD MAIN RD, RIGHT INTO MODE ST, RIGHT INTO R1 02 RIG AT M13 TAKE PINETOWN / WESTMEAD OFF RAMP, LEFT INTO OLD MAIN RD, RIGHT INTO MODE ST, RIGHT INTO TO R 103 RIG AT M13 TAKE PINETOWN / WESTMEAD OFF FAMP, LEFT INTO OLD MAIN RD, RIGHT INTO MODE ST, RIGHT INTO TO A 103 RIG AT M13 TAKE PINETOWN. DROP OFF ONLY NO PICKING UP AT PINETOWN. INTO CHAPEL ST, RIGHT INTO MODE ST, RIGHT INTO MARKET RD, RIGHT INTO OND PICKING UP AT PINETOWN. INTO CHAPEL ST, RIGHT INTO MOMPT ON AND ROP OFF ONLY NO PICKING UP AT PINETOWN. INTO CHAPEL ST, RIGHT INTO MARKET RD, RIGHT INTO MARKET RD, RIGHT INTO MARKET RD, RIGHT INTO MAIN RD, RIGHT INTO ADAPEL ST, RIGHT INTO MARKET RD, RIGHT INTO MARKET RD, RIGHT INTO WARWICK AVE, LEFT ONTO N3 NORTHBOUND, TAKE CATO RIDGE OFF 103, LEFT INTO NAGEL DAM RD, RIGHT INTO P423 TO APPROVED TAXI RANK IN SWAYIMANE. DROP OFF ON ROADS D1017, D457 SWAYIMANE PERMITTED. ALTERNATIVE INBOUND ROUTE: FROM LANCERS RD RANK DURBAN, LEFT INTO WARWICK AVE INTO N3 NORTHBOUND, TAKE OFF RAMP AT GREYTOWN RD PIET R33 RIGHT INTO R014 RIGHT INTO WINDYHILL RD LEFT INTO D599 TO APPROVED TAXI RANK AT SWAYIMANE. 12.3 2100M921006S10049477 - WARTBURG TO GREYTOWN. OUTBOUND FROM: APPROVED TAXI RANK IN WARTBURG INTO MILL RD, RIGH	
 CHURCH ST, LEFT INTO MARKET ST RANK DROP OFF AT MARKET RANK, LEFT INTO LONG MARKET ST, LEFT INTO RETIEF ST, RI TO CHURCH ST RANK NO 5 BELOW EAST ST. INBOUND ROUTE: FROM CHURCH ST RANK NO 5 INTO EAST ST, INTO CHURCH ST, INTO R33 RIGHT INTO R614 TO APPROVED TAXI RANK AT WARTBURG. 2100M921004R10049475 - SWAYIMANE TO DURBAN VIA HAMMERSDALE AND PINETOWN. OUTBOUND FROM: APPROVED TAXI RANK AT SWAYIMANE, LEFT INTO P423 LEFT INTO NAGEL DAM RD (MR1-3), RIGHT INTO R 10 APPROVED TAXI RANK AT HAMMERSDALE DROP OFF PASSENGERS. NO PICKING UP AT HAMMERSDALE. RETURN TO R 103 RIG AT M13 TAKE PINETOWN / WESTMEAD OFF RAMP, LEFT INTO OLD MAIN RD, RIGHT INTO MODDLE ST, RIGHT INTO R103 RIG AT M13 TAKE PINETOWN / WESTMEAD OFF RAMP, LEFT INTO OLD MAIN RD, RIGHT INTO MODDLE ST, RIGHT INTO R103 RIG AT M13 TAKE PINETOWN / WESTMEAD OFF RAMP, LEFT INTO OLD MAIN RD, RIGHT INTO MODDLE ST, RIGHT INTO ROMOTIC INTO NA3, LEFT INTO MAR RIGHT INTO MARKET RD, RIGHT INTO OLD MAIN RD, RIGHT INTO LANCERS RD TO APPROVED RANK RD RANK. INBOUND FROM: LANCERS RD RANK DURBAN, LEFT INTO WARWICK AVE, LEFT ONTO N3 NORTHBOUND, TAKE CATO RIDGE OFF 103, LEFT INTO NAGEL DAM RD, RIGHT INTO P423 TO APPROVED TAXI RANK IN SWAYIMANE. DROP OFF ON ROADS D1017, D457 SWAYIMANE PERMITTED. ALTERNATIVE INBOUND ROUTE: FROM LANCERS RD RANK DURBAN, LEFT INTO WARWICK AVE INTO N3 NORTHBOUND, TAKE OFF RAMP AT GREYTOWN RD PIET R33 RIGHT INTO R614 RIGHT INTO WINDYHILL RD LEFT INTO D599 TO APPROVED TAXI RANK AT SWAYIMANE. 2100M921006S10049477 - WARTBURG TO GREYTOWN. OUTBOUND FROM: APPROVED TAXI RANK IN WARTBURG INTO MILL RD, RIGHT INTO R614, RIGHT INTO NOODSBURG RD, LEFT I RIGHT INTO R33, RIGHT ONTO SERGEANT ST, TO APPROVED TAXI RANK IN GREYTOWN. INBOUND FROM: APPROVED TAXI RANK IN GREYTOWN, INTO SERGEANT ST INTO R 33 INTO KHAMANZI RD, INTO NOODSBURG RD, LEFT I 	
OUTBOUND FROM: APPROVED TAXI RANK AT SWAYIMANE, LEFT INTO P423 LEFT INTO NAGEL DAM RD (MR1-3), RIGHT INTO R 10 APPROVED TAXI RANK AT HAMMERSDALE DROP OFF PASSENGERS. NO PICKING UP AT HAMMERSDALE. RETURN TO R 103 RIC AT M13 TAKE PINETOWN / WESTMEAD OFF RAMP, LEFT INTO OLD MAIN RD, RIGHT INTO MODDIE ST, RIGHT INTO HILL ST, LEFT APPROVED TAXI RANK AT PINETOWN. DROP OFF ONLY NO PICKING UP AT PINETOWN. INTO CHAPEL ST, RIGHT INTO FOMPTO INTO N3, LEFT INTO M4, RIGHT INTO MARKET RD, RIGHT INTO UNIVERSITY AVE, RIGHT INTO LANCERS RD TO APPROVED RANK RD RANK. INBOUND FROM: LANCERS RD RANK DURBAN, LEFT INTO WARWICK AVE, LEFT ONTO N3 NORTHBOUND, TAKE CATO RIDGE OFF 103, LEFT INTO NAGEL DAM RD, RIGHT INTO P423 TO APPROVED TAXI RANK IN SWAYIMANE. DROP OFF ON ROADS D1017, D457 SWAYIMANE PERMITTED. ALTERNATIVE INBOUND ROUTE: FROM LANCERS RD RANK DURBAN, LEFT INTO WARWICK AVE INTO N3 NORTHBOUND, TAKE OFF RAMP AT GREYTOWN RD PIET R33 RIGHT INTO R614 RIGHT INTO WINDYHILL RD LEFT INTO D599 TO APPROVED TAXI RANK AT SWAYIMANE. 12.3 2100M921006S10049477 - WARTBURG TO GREYTOWN. OUTBOUND FROM: APPROVED TAXI RANK IN WARTBURG INTO MILL RD, RIGHT INTO R614, RIGHT INTO NOODSBURG RD, LEFT I RIGHT INTO R33, RIGHT ONTO SERGEANT ST, TO APPROVED TAXI RANK IN GREYTOWN. INBOUND FROM: APPROVED TAXI RANK IN GREYTOWN, INTO SERGEANT ST INTO R 33 INTO KHAMANZI RD, INTO NOODSBURG RD, LEFT I	GHT INTO BERG ST
APPROVED TAXI RANK AT HAMMERSDALE DROP OFF PASSENGERS. NO PICKING UP AT HAMMERSDALE. RETURN TO R 103 RIU AT M13 TAKE PINETOWN / WESTMEAD OFF RAMP, LEFT INTO OLD MAIN RD, RIGHT INTO MODIE ST, RIGHT INTO HILL ST, LEFT APPROVED TAXI RANK AT PINETOWN. DROP OFF ONLY NO PICKING UP AT PINETOWN. INTO CHAPEL ST, RIGHT INTO CROMPTC INTO N3, LEFT INTO M4, RIGHT INTO MARKET RD, RIGHT INTO UNIVERSITY AVE, RIGHT INTO LANCERS RD TO APPROVED RANK RD RANK. INBOUND FROM: LANCERS RD RANK DURBAN, LEFT INTO WARWICK AVE, LEFT ONTO N3 NORTHBOUND, TAKE CATO RIDGE OFF 103, LEFT INTO NAGEL DAM RD, RIGHT INTO P423 TO APPROVED TAXI RANK IN SWAYIMANE. DROP OFF ON ROADS D1017, D457 SWAYIMANE PERMITTED. ALTERNATIVE INBOUND ROUTE: FROM LANCERS RD RANK DURBAN, LEFT INTO WARWICK AVE INTO N3 NORTHBOUND, TAKE OFF RAMP AT GREYTOWN RD PIET R33 RIGHT INTO R614 RIGHT INTO WINDYHILL RD LEFT INTO D599 TO APPROVED TAXI RANK AT SWAYIMANE. 2100M921006S10049477 - WARTBURG TO GREYTOWN. OUTBOUND FROM: APPROVED TAXI RANK IN WARTBURG INTO MILL RD, RIGHT INTO R614, RIGHT INTO NOODSBURG RD, LEFT I RIGHT INTO R33, RIGHT ONTO SERGEANT ST, TO APPROVED TAXI RANK IN GREYTOWN. INBOUND FROM: APPROVED TAXI RANK IN GREYTOWN, INTO SERGEANT ST INTO R 33 INTO KHAMANZI RD, INTO NOODSBURG RD, LEFT I	
 103, LEFT INTO NAGEL DAM RD, RIGHT INTO P423 TO APPROVED TAXI RANK IN SWAYIMANE. DROP OFF ON ROADS D1017, D457 SWAYIMANE PERMITTED. ALTERNATIVE INBOUND ROUTE: FROM LANCERS RD RANK DURBAN, LEFT INTO WARWICK AVE INTO N3 NORTHBOUND, TAKE OFF RAMP AT GREYTOWN RD PIET R33 RIGHT INTO R614 RIGHT INTO WINDYHILL RD LEFT INTO D599 TO APPROVED TAXI RANK AT SWAYIMANE. 2100M921006S10049477 - WARTBURG TO GREYTOWN. OUTBOUND FROM: APPROVED TAXI RANK IN WARTBURG INTO MILL RD, RIGHT INTO R614, RIGHT INTO NOODSBURG RD, LEFT I RIGHT INTO R33, RIGHT ONTO SERGEANT ST, TO APPROVED TAXI RANK IN GREYTOWN. INBOUND FROM: APPROVED TAXI RANK IN GREYTOWN, INTO SERGEANT ST INTO R 33 INTO KHAMANZI RD, INTO NOODSBURG R 	GHT ONTO N3, LEFT INTO LINK RD TO IN ST, LEFT INTO M13,
FROM LANCERS RD RANK DURBAN, LEFT INTO WARWICK AVE INTO N3 NORTHBOUND, TAKE OFF RAMP AT GREYTOWN RD PIET R33 RIGHT INTO R614 RIGHT INTO WINDYHILL RD LEFT INTO D599 TO APPROVED TAXI RANK AT SWAYIMANE. 12.3 2100M921006S10049477 - WARTBURG TO GREYTOWN. OUTBOUND FROM: APPROVED TAXI RANK IN WARTBURG INTO MILL RD, RIGHT INTO R614, RIGHT INTO NOODSBURG RD, LEFT I RIGHT INTO R33, RIGHT ONTO SERGEANT ST, TO APPROVED TAXI RANK IN GREYTOWN. INBOUND FROM: APPROVED TAXI RANK IN GREYTOWN, INTO SERGEANT ST INTO R 33 INTO KHAMANZI RD, INTO NOODSBURG I	
R33 RIGHT INTO R614 RIGHT INTO WINDYHILL RD LEFT INTO D599 TO APPROVED TAXI RANK AT SWAYIMANE. 12.3 2100M921006S10049477 - WARTBURG TO GREYTOWN. OUTBOUND FROM: APPROVED TAXI RANK IN WARTBURG INTO MILL RD, RIGHT INTO R614, RIGHT INTO NOODSBURG RD, LEFT I RIGHT INTO R33, RIGHT ONTO SERGEANT ST, TO APPROVED TAXI RANK IN GREYTOWN. INBOUND FROM: APPROVED TAXI RANK IN GREYTOWN, INTO SERGEANT ST INTO R 33 INTO KHAMANZI RD, INTO NOODSBURG I	
OUTBOUND FROM: APPROVED TAXI RANK IN WARTBURG INTO MILL RD, RIGHT INTO R614, RIGHT INTO NOODSBURG RD, LEFT I RIGHT INTO R33, RIGHT ONTO SERGEANT ST, TO APPROVED TAXI RANK IN GREYTOWN. INBOUND FROM: APPROVED TAXI RANK IN GREYTOWN, INTO SERGEANT ST INTO R 33 INTO KHAMANZI RD, INTO NOODSBURG I	ERMARITZBURG INTO
RIGHT INTO R33, RIGHT ONTO SERGEANT ST, TO APPROVED TAXI RANK IN GREYTOWN. INBOUND FROM: APPROVED TAXI RANK IN GREYTOWN, INTO SERGEANT ST INTO R 33 INTO KHAMANZI RD, INTO NOODSBURG I	
	NTO KHAMANZI RD,
	RD, INTO D681, INTO
12.4 2202L32100H310049474 - SWAYIMANE TO PIETERMARITZBURG.	
OUTBOUND ROUTE: FROM APPROVED TAXI RANK AT SWAYIMANE INTO P423, LEFT INTO R614, LEFT INTO R33 INTO GREYTOWN STREET, TURN RIGHT INTO RETIEF ST, RIGHT INTO BERG ST TO CHURCH ST RANK NO.5.	RD, INTO CHURCH
INBOUND ROUTE: FROM CHURCH ST RANK NO 5 INTO EAST ST, INTO CHURCH ST, INTO GREYTOWN RD, INTO R33 RIGHT INTO F APPROVED TAXI RANK AT SWAYIMANE.	
12.5 2100M92100H310049478 - WARTBURG TO NEW HANOVER	K614 INTO P423 TO
OUTBOUND ROUTE: FROM APPROVED TAXI RANK AT WARTBURG INTO MILL RD, LEFT INTO R 614, RIGHT INTO SCHROEDER'S R LEFT TO APPROVED TAXI RANK AT NEW HANOVER.	K614 INTO P423 TO
INBOUND ROUTE: FROM APPROVED TAXI RANK AT NEW HANOVER INTO R 33 INTO SCHROEDER RD INTO R 614, INTO MILL RD T RANK AT WARTBURG.	
12.6 2100M92100H310049476 - WARTBURG TO DALTON.	D, LEFT INTO R 33
FROM APPROVED TAXI RANK IN WARTBURG INTO MILL RD, RIGHT INTO R 614, LEFT INTO D681 INTO NOODSBURG RD LEFT INTO APPROVED TAXI RANK AT DALTON.	D, LEFT INTO R 33
INBOUND ROUTE.	D, LEFT INTO R 33 O APPROVED TAXI
FROM APPROVED TAXI RANK AT DALTON, INTO NOODSBURG RD INTO D681INTO R614 INTO MILL RD TO APPROVED TAXI RANK	D, LEFT INTO R 33 O APPROVED TAXI

	transport Department: Transport Province of KwaZulu-Natal		GAZETTE LGKZNG47-2024-FEB REGION: ALL
1)	Application Number: APP0170608	2)	Gazette Number: LGKZNG47-2024-FEB
3)	Applicant: BM THABEDE ID NO. 5612110255087 Association: KLIPRIVER TAXI ASSOCIATION	4)	Applicant Address: PRIVATE BAG 9924 LADYSMITH
			3370
5)	Existing Licence Holder: NOT APPLICABLE ID NO. NOT APPLICABLE	6)	Existing Licence Holder Address: NOT APPLICABLE
7)	Type of application: NEW OPERATING LICENCE	8)	Operating Licence Number: LGKZN0303001449
9)	Vehicle Type: MINIBUS	10)	1 X 15 (SEATED) + 0 (STANDING)
11)	Region: UTHUKELA		
12.1	2202DG2100BF00051104 - DRIEFONTEIN TO LADYSMITH FROM APPROVED TAXI RANK IN MATHONDWANE TAXI RANK TO STA ALONG DRIEFONTEIN ROAD, D837, TURN OFF RANJIESVLAKTE, LOAL LOAD AND OFFLOAD ALONG DRIEFONTEIN ROAD, TURN LEFT INTO \ DRIEFONTEIN ROAD D837, ALONG DRIEFONTEIN ROAD D837, INTO D MTATENI, TURN OFF, LOAD AND OFF LOAD, ALONG DRIEFONTEIN RO DRIEFONTEIN ROAD, D837, TURN INTO NEWCASTLE ROAD N11, TURN OFF LOAD AND TURN RIGHT INTO ALFRED STREET, TURN LEFT INTO TAXI RANK. ALTERNATIVELY FROM ALFRED STREET, TURN LEFT INTT STREET, TURN RIGHT INTO LYELL STREET TAXI RANK, AND BACK TO FROM ILLING ROAD TAXI RANK TURN LEFT INTO ILLING ROAD, TAXI RANK NEWCASTLE ROAD, ALTERNATIVELY FROM ILLING ROAD TAXI RANK NEWCASTLE ROAD N11, TURN OFF LOAD AND OFFLOAD, ALONG D) DRIEFONTEIN ROAD TURN RIGHT INTO WATERSHED AND BALDASKF DRIEFONTEIN ROAD AND TURN OFF TO GUDLINTABA LOAD AND OFF INTO NGOGO BACK TO MATHONDWANE TAXI RANK AS PER FORWAR	D AND OFF LOA WATERSHED AI OOGNNHOEK, TI DAD, D837 NTSI DAD, D837 NTSI DAD, D837 NTSI D (LING ROAD U RUCHISON D (LLING ROAD I RIGHT INTO AI ALONG DRIEFC RIEFONTEIN RC RAAL LOAD ANE T-OAD, DRIEFO	D. ALONG DRIEFONTEIN ROAD D837 GUDLINTABN TURN OFF ND BALDASKRAAL, LOAD AND OFF LOAD AND BACK TO URN OFF LOAD AND OFF LOAD AND BACK TO INN OFF LOAD AND OFF LOAD, ALONG OMPSON ROAD, ALONG THOMPSON ROAD INTO ILLING ROAD, ROAD INTO LYELL STREET AND TURN LEFT INTO LYELL STREET STREET, TURN LEFT INTO KING STREET, TURN LEFT INTO LYELL LFRED STREET ALONG ALFRED STREET TURN RIGHT INTO INTO ILLING ROAD INTO THOMPSON ROAD, TURN RIGHT INTO INTEIN ROAD INTO THOMPSON ROAD, TURN RIGHT INTO INTEIN ROAD INTO NTSHALINTSHALI TURN OFF AND LOAD AND DAD B837 TO DOORNHOEK TURN ROAD, TURN RIGHT INTO O OFFLOAD BACK TO DRIEFONTEIN ROAD, TURN RIGHT INTO

	bepartment: Transport		GAZETTE LGKZNG47-2024-FEB
-	Province of KwaZulu-Natal		REGION: ALL
1)	Application Number: APP0170609	2)	Gazette Number: LGKZNG47-2024-FEB
3)	Applicant: BM THABEDE ID NO. 5612110255087 Association: KLIPRIVER TAXI ASSOCIATION	4)	Applicant Address: PRIVATE BAG 9924 LADYSMITH
5)	Existing Licence Holder: NOT APPLICABLE ID NO. NOT APPLICABLE	6)	3370 Existing Licence Holder Address: NOT APPLICABLE
7)	Type of application: NEW OPERATING LICENCE	8)	Operating Licence Number: LGKZN0303001450
9)	Vehicle Type: MINIBUS	10)	1 X 13 (SEATED) + 0 (STANDING)
11)	Region: UTHUKELA		
12.1	2202DH2202DH00051140 - FROM KLIPRIVER TAXI RANK TO POINTS W DOWN OF PASSENGERS EN ROUTE.	ITHIN THE PRO	VINCE OF KWAZULU-NATAL ONLY. NO PICKING UP OR SETTING
12.2	2202DK2100BF00051105 - BURFORD TO LADYSMITH/EMNAMBITHI FROM APPROVED TAXI RANK AT BURFORD - ESIDAKENI, TURN LEFT OR RIGHT INTO 287 AND PROCEED ALONG D287 INTO SGODIPHOLA, LOAD AND OFFLOAD ALONG D287 AND TURN RIGHT INTO DRIEFONTEIN ROAD AND TURN RIGHT INTO NEWCASTLE ROAD N1.TURN LEFT INTO THOMPSON ROAD AND PROCEED WITH THOMPSON ROAD INTO ILLING ROAD, OFFLOAD, TURN RIGHT INTO ALFRED STREET ALONG SALLFRED STREET AND TURN LEFT INTO MURCHISON STREET ALONG MURCHINSON OFFLOAD AND TURN LEFT INTO KING STREET AND TURN LEFT INTO LYELL STREET AND TURN RIGHT INTO LYELL STREET TAXI RANK AND RETURN TO ILLING ROAD.		
	ALTERNATIVE: FROM ALFRED STREET TURN LEFT INTO CRAWSHAW ROAD INTO CF LYELL STREET TAXI RANK, AND RETURN TO ILLING ROAD TAXI RANK		D INTO LYELL STREET ALONG LYELL STREET TURN LEFT INTO
12.3	2202DH2202DH00051141 - CONDITIONS/RESTRICTIONS		
	PASSENGERS MAY BE PICKED UP AND/OR SET DOWN ONLY AT DES	IGNATED TAXI	RANK OR TAXI STOP, WHICH SHALL EXCLUDE BUS STOPS.
	ON THE INBOUND TRIP TO DURBAN, NEWCASTLE, DUNDEE, COLENS THE MAGISTERIAL OF KLIPRIVER UNTIL REACHING THE DESTINATIO		NO PASSENGERS MAY BE PICKED UP ENROUTE FROM LEAVING
	ON THE RETURN TRIP TO KKLIPRIVER, NO PASSENGERS MAY BE SE	T DOWN UNTIL	REACHING THE MAGISTERIAL DISTRICT OF KLIPRIVER.
	ENTRY OR RANKING ON PRIVATE PROPERTY IS NOT PERMITTED WI TO THE BOARD BEFORE ISSUE OPERATING LICENCE.	THOUT PERMIS	SION OF THE LANDLORD, A COPY OF WHICH MUST BE SUPPLIED
	WITHOUT HAVING ENTERED INTO AN AGREEMENT WITH OTHER OPE ACT 22 OF 2000, THE PICKING UP OR SETTING DOWN OF PASSENGE BE SUPPLIED TO THE BOARD.		
	AT RANKS, WHETHER ON -STREET OR OFF-STREET, ONLY THE TAXI RANK, EXCESS VEHICLES MUST HOLD ELSEWHERE AT DESIGNATED		
	RANK PERMITS OR LETTERS OF AUTHORITY MUST BE PRODUCED IN TOWNS AND CITIES.	NRESPECT OF	ALL RANKS IN MUNICIPAL ARREARS, IN PARTICULAR MAJOR
	THE ALLOCATION OF ANY ROUTE OR PORTION OF A ROUTE IS SUBJ GOOD FAITH AND THAT SUCH ROUTE WILL BE INVALID SHOULD IT TI CONFLICT DUE TO IT HAVING BEEN APPROVED BASED ON INCORRE ERROR. IN SUCH INSTANCE THE OPERATING LICENCE MUST BE RET	RANSPIRE THA	T THE ROUTE OR PORTION THEREOF WILL, OR HAS CAUSED NFORMATION SUPPLIED TO THE BOARD OR AS A RESULT OF AN
	THE VEHICLE MUST BE COVERED BY MOTOR VEHICLE INSURANCE A	AS WELL AS PE	RSONAL LIABILITY INSURANCE.

	transport Department: Transport Province of KwaZulu-Natal		GAZETTE LGKZNG47-2024-FEB REGION: ALL			
1)	Application Number: APP0170630	2)	Gazette Number: LGKZNG47-2024-FEB			
3)	Applicant: HM MADIBA ID NO. 6807165648082 Association: BULWER & DONNYBROOK TAXI ASSOCIATION	4)	Applicant Address: P O BOX 79 DONNYBROOK 3237			
5)	Existing Licence Holder: ST MADIBA ID NO. 4605190319089	6)	Existing Licence Holder Address: P O BOX 79 DONNYBROOK KWAZULU NATAL 3237			
7)	Type of application: RENEWAL AND DECEASED TRANSFER	8)	Operating Licence Number: LGKZN0503000833			
9)	Vehicle Type: MINIBUS	10)	1 X 15 (SEATED) + 0 (STANDING)			
11)	Region: HARRY GWALA					
12.1	22068T22068T00051145 - DONNYBROOK TO PIETERMARITZBURG					
	INBOUND					
	FROM: DONNYBROOK, ROUTE - PASSING: (MR23), MR7, MOSES MAB STREET, PITERMARITZ STREET, HAVELOCK STREET TO BAVERSTOO					
	OUTBOUND:					
	FROM: BAVERSTOCK TAXI TERMINAL-OFF PINE/HAVELOCK (KPC003 (EDENDALE) ROAD, MR7, (MR23) TO DONNYBROOK.	7), ROUTE - PA	SSING:HAVELOCK STREET, PINE STREET, MOSES MABHIDA			
12.2	2206L021004R00051147 - BULWER TO DURBAN					
	INBOUND FROM: BULWER, ROUTE - PASSING: D782,MR23, MR7, MOSES MABHIDA (EDENDALE) ROAD, ARCHIE GUMEDE (NEWPORT) ROAD, GLADYS MANZI (MURRAY) ROAD, CB DOWNES, MARKET, N3, M13, OLD MAIN ROAD, CROMPTON ROAD, M13, N3 TO DURBAN.					
	OUTBOUND:					
	FROM: DURBAN ROUTE - PASSING: N3, MARKET ROAD, CB DOWNES, GLADYS MANZI (MURRAY)ROAD, ARCHIE GUMEDE (NEWPRT), MOSES MABHIDA (EDENDALE) ROAD, MR7, MR23,D782 TO BULWER.					
	RESTRICTIONS:					
	IN PINETOWN, ONLY OFF-LOADING OF PASSENGERS IS PERMITTED.	. THE LOADING	OF PASSENGERS IN PINETOWN IS NOT PERMITTED.			
12.3	2206L022069U10051149 - BULWER TO IXOPO.					
	INBOUND FROM: BULWER ROUTE - PASSING: MR7, MR23 TO IXOPO.					
	OUTBOUND FROM: IXOPO ROUTE - PASSING: MR23,MR7 TO BULWEF	۶.				
12.4	2206L02202B910051150 - BULWER TO UNDERBERG					
	INBOUND FROM: BULWER ROUTE - PASSING: MR7.P126 TO UNDERB	ERG.				
	OUTBOUND FROM: UNDERBERG ROUTE - PASSING: P126,MR7 TO BU	JLWER.				
12.5	22068T22069U10051152 - CENTECOW MISSION TO IXOPO.					
	INBOUND FROM: CENTECOW MISSION ROUTE - PASSING: D1349, D1: TO IXOPO.		MR23			
	OUTBOUND: FROM: IXOPO ROUTE - PASSING: MR23, MR8, P427, D134 TO CENTOCOW MISSION.	5,D1349				
12.6	22068T2100H300051144 - BULWER TO PIETERMARITZBURG.					
	INBOUND: FROM BULWER. ROUTE: MR7, MOSES MABHIDA (EDENDALE) ROAD, LANGALIBALELE STREET TO BAVERSTOCK TAXI TERMINAL-OFF PINE/HAVELOCK (KP4	(LONGMARKE C0037).	T) STREET, RETIEF STREET, PIETERMARITZ STREET, HAVELOCK			
	OUTBOUND: FROM BAVERSTOCK TAXI TERMINAL-OFF PINE/HAVELC ROUTE -PASSING: HAVELOCK STREET,PINE STREET,MOSES MABHIE					
12.7	2206SC2100H310051146 - CENTECOW TO PIETEMARITZBURG.					
	INBOUND: FROM CENTECOW MISSION. ROUTE - PASSING: (D1349, D1345, P427, P422), MR7 MOSES MABHID/ STREET,PIETERMARITZ STREET,HAVELOCK STREET TO (DESTINATI					
	OUTBOUND: FROM BAVERSTOCK TAXI TERMINAL-OFF PINE/HAVELC ROUTE - PASSING: HAVELOCK STREET, PINE STREET, MOSES MABH					
12.8	2206L022068T10051148 - BULWER TO HLANGANANI. INBOUND: FROM BULWER ROUTE: MR23, MR7, D1220, MR7, P419,D1208, RETURN P419, D1208,T	O HLANGANAN	NI.			
	OUTBOUND: FROM HLANGANANI ROUTE - PASSING: P419, MR7 D1220, RETURN D1220, MR7, MR23 TO E	ULWER.				



transport Department: Transport

Province of KwaZulu-Natal

12.9 22068T22068T00051151 - DONNYBROOK TO CREIGHTON. INBOUND: FROM DONNYBROOK ROUTE - PASSING: MR23,MR8,P246 TO CREIGHTON. OUTBOUND: FROM UNDERBERG ROUTE - PASSING: P246, MR8,P89,MR23 TO BULWER.

GAZETTE LGKZNG47-2024-FEB **REGION: ALL**

CONTINUES ON PAGE 130 OF BOOK 2

Printed by and obtainable from the Government Printer, Bosman Street, Private Bag X85, Pretoria, 0001. Contact Centre Tel: 012-748 6200. eMail: info.egazette@gpw.gov.za Publications: Tel: (012) 748 6053, 748 6061, 748 6065

This gazette is also available free online at www.gpwonline.co.za



KwaZulu-Natal Province KwaZulu-Natal Provinsie

ISIFUNDAZWE SAKWAZULU-NATALI

Provincial Gazette • Provinsiale Koerant • Igazethi Yesifundazwe


(Registered at the post office as a newspaper) • (As 'n nuusblad by die poskantoor geregistreer) (Irejistiwee njengephephandaba eposihhovisi)

Vol: 18

PIETERMARITZBURG 28 MARCH 2024 28 MAART 2024

No: 2670

PART 2 OF 2



a

	transport Department: Transport Province of KwaZulu-Natal		GAZETTE LGKZNG47-2024-FEB REGION: ALL	
1)	Application Number: APP0170681	2)	Gazette Number: LGKZNG47-2024-FEB	
3)	Applicant: PT ZUMA ID NO. 6712135464083 Association: GRANGE AND WESTGATE TAXI ASSOCIATION	4)	Applicant Address: 76 A STOTT ROAD PRESTBURY PIETERMARITZBURG 3201	
5)	Existing Licence Holder: NOT APPLICABLE ID NO. NOT APPLICABLE	6)	Existing Licence Holder Address: NOT APPLICABLE	
7)	Type of application: NEW OPERATING LICENCE	8)	Operating Licence Number: NOTAVAILABLE	
9)	Vehicle Type: MINIBUS	10)	1 X 14 (SEATED) + 0 (STANDING)	
11)	Region: UMGUNGUNDLOVU			
12.1	KZNNRCBC601NS122655 - Grange Taxi rank to Mkhondeni and return. ROUTE 1: GRANGE TO MKHONDENI FROM GRANGE TAXI RANK IN WHITE ROAD, TURN RIGHT INTO TURNBULL, RIGHT INTO BAKEWELL, LEFT INTO SKHUMBUZO NGWENYA ROAD, TURN LEFT INTO UNNAMED ROAD, RIGHT INTO CORBETT, JORDAAN ROAD, UNNAMED ROAD, TOWNING ROAD, RIGHT INTO WHITE ROAD, LEFT INTO REGGIE HADEBE, TRAVEL FOR 6 KMS TURN RIGHT INTO UNNAMED ROAD INTO SHENSTONE FARM, BACK TO REGGIE HADEBE ROAD, TURN RIGHT INTO GLADYS MANZI ROAD, RIGHT INTO OLD FIELD ROAD, LEFT INTO HAWORTH ROAD, RIGHT INTO YARBOROUGH ROAD, LEFT INTO SHORTS RETREAT ROAD, LEFT INTO HALSTED ROAD, LEFT INTO CB DOWNES ROAD, LEFT INTO BAKEWELL, TURNBULL INTO GRANGE & WESTGATE TAXI ROAD, ARCHIE GUMEDE DRIVE, RIGHT INTO SKHUMBUZO NGWENYA ROAD, RIGHT INTO BAKEWELL, TURNBULL INTO GRANGE & WESTGATE TAXI RANK IN WHITE ROAD. PICKING AND DROPPING PASSENGERS ON DESIGNATED SPOTS ALONG THE ROUTE TO AND FROM MKHONDENI.			

		transport Department: Transport Province of KwaZulu-Natal		GAZETTE LGKZNG47-2024-FEB REGION: ALL
1)	Application Nun	nber: APP0170520	2)	Gazette Number: LGKZNG47-2024-FEB
3)	Applicant: KH M ID NO. 84090306 Association: ZA		4)	Applicant Address: P.O BOX 679 UMKOMAAS 4170
5)	Existing Licence ID NO. 61020157	e Holder: MS MJWARA 01087	6)	Existing Licence Holder Address: PO BOX 679 UMKOMAAS
				4170
7)	Type of applicat	ion: DECEASED TRANSFER	8)	Operating Licence Number: LGKZN1003001482
9)	Vehicle Type: M	INIBUS	10)	1 X 13 (SEATED) + 0 (STANDING)
11)	Region: UGU-O	GWINI		
12.1	FROM APPROVE R612 TO UMZINTO FROM UMZINTO REVERSE FROM APPROVE REVERSE FROM APPROVE REVERSE FROM APPROVE REVERSE	TO TAXI RANK. TAXI RANK RETURN TO R612, RIGHT INTO R612, ANI ED TAXI RANK IN KENTERTON D971, RIGHT INTO R61: ED TAXI RANK AT KENTERTON ALONG D691, INTO R6 ED TAXI RANK AT KENTERTON ALONG D307, INTO R6	D RETURN TO K 2 TO UMZINTO 1 12 TO UMZINTO	IROUGH BHOBHOBAO, MPONDO AND SIJAHILI, INTO AND ALONG ENTERTON TAXI RANK ALONG THE FORWARD ROUTE IN TAXI RANK AND RETURN ALONG THE FORWARD, ROUTE IN TAXI RANK AND RETURN ALONG THE, FORWARD ROUTE IN
12.2	20018A22067A00	053170 - KENTERTON TO HIGHFLATS		
	FROM APPROVE	ED TAXI RANK IN KENTERTON, RIGHT INTO AND ALO	NG R612, TO HIC	SHFLATS TAXI RANK AND RETURN ALONG THE FORWARD ROUTE
12.3	20018A22067A00	053173 - KENTERTON TO IFAFA GATE		
	THROUGH ENDL	INI EBOVU AND ETIYENI (PICK	LONG D336. TUP	NE, KWAMVUMBU AND KWA MHLONGO, TURN INTO D336, PASS RN LEFT INTO R612, PROCEED TO IFAFA GATEAPPROVED TAXI

	transport Department: Transport Province of KwaZulu-Natal		GAZETTE LGKZNG47-2024-FEB REGION: ALL	
1)	Application Number: APP0170688	2)	Gazette Number: LGKZNG47-2024-FEB	
3)	Applicant: VS DUMA ID NO. 7812165337081 Association: GRANGE AND WESTGATE TAXI ASSOCIATION	4)	Applicant Address: 93 TURNBULL ROAD RIDGE PARK PIETERMARITZBURG 3201	
5)	Existing Licence Holder: NOT APPLICABLE ID NO. NOT APPLICABLE	6)	Existing Licence Holder Address: NOT APPLICABLE	
7)	Type of application: NEW OPERATING LICENCE	8)	Operating Licence Number: NOTAVAILABLE	
9)	Vehicle Type: MINIBUS	10)	1 X 9 (SEATED) + 0 (STANDING)	
11)	Region: UMGUNGUNDLOVU			
12.1	KZNNRCBC601NS122655 - Grange Taxi rank to Mkhondeni and return. ROUTE 1: GRANGE TO MKHONDENI FROM GRANGE TAXI RANK IN WHITE ROAD, TURN RIGHT INTO TURNBULL, RIGHT INTO BAKEWELL, LEFT INTO SKHUMBUZO NGWENYA ROAD, TURN LEFT INTO UNNAMED ROAD, RIGHT INTO CORBETT, JORDAAN ROAD, UNNAMED ROAD, TOWNING ROAD, RIGHT INTO WHITE ROAD, LEFT INTO REGGIE HADEBE, TRAVEL FOR 6 KMS TURN RIGHT INTO UNNAMED ROAD INTO SHENSTONE FARM, BACK TO REGGIE HADEBE ROAD, TURN RIGHT INTO GLADYS MANZI ROAD, RIGHT INTO OLD FIELD ROAD, LEFT INTO HAWORTH ROAD, RIGHT INTO YARBOROUGH ROAD, LEFT INTO SHORTS RETREAT ROAD, LEFT INTO HALSTED ROAD, LEFT INTO CB DOWNES ROAD, LEFT INTO GLADYS MANZI ROAD, ARCHIE GUMEDE DRIVE, RIGHT INTO SKHUMBUZO NGWENYA ROAD, RIGHT INTO BAKEWELL, TURNBULL INTO GRANGE & WESTGATE TAXI RANK IN WHITE ROAD. PICKING AND DROPPING PASSENGERS ON DESIGNATED SPOTS ALONG THE ROUTE TO AND FROM MKHONDENI.			

	transport Department: Transport Province of KwaZulu-Natal		GAZETTE LGKZNG47-2024-FEB REGION: ALL
1)	Application Number: APP0170677	2)	Gazette Number: LGKZNG47-2024-FEB
3)	Applicant: BJ MADONDA ID NO. 5706125821089 Association: GRANGE AND WESTGATE TAXI ASSOCIATION	4)	Applicant Address: PO BOX 722 PIETERMARITZBURG 3201
5)	Existing Licence Holder: NOT APPLICABLE ID NO. NOT APPLICABLE	6)	Existing Licence Holder Address: NOT APPLICABLE
7)	Type of application: NEW OPERATING LICENCE	8)	Operating Licence Number: NOTAVAILABLE
9)	Vehicle Type: MINIBUS	10)	1 X 15 (SEATED) + 0 (STANDING)
11)	Region: UMGUNGUNDLOVU		
12.1	KZNNRCBC601NS122655 - Grange Taxi rank to Mkhondeni and return. ROUTE 1: GRANGE TO MKHONDENI FROM GRANGE TAXI RANK IN WHITE ROAD, TURN RIGHT INTO TURNBULL, RIGHT INTO BAKEWELL, LEFT INTO SKHUMBUZO NGWENYA ROAD, TURN LEFT INTO UNNAMED ROAD, RIGHT INTO CORBETT, JORDAAN ROAD, UNNAMED ROAD, TOWNING ROAD, RIGHT INTO WHITE ROAD, LEFT INTO REGGIE HADEBE, TRAVEL FOR 6 KMS TURN RIGHT INTO UNNAMED ROAD INTO SHENSTONE FARM, BACK TO REGGIE HADEBE ROAD, TURN RIGHT INTO GLADYS MANZI ROAD, RIGHT INTO OLD FIELD ROAD, LEFT INTO HAWORTH ROAD, LEGT INTO GLADYS MANZI RETREAT ROAD, LEFT INTO HALSTED ROAD, LEFT INTO CB DOWNES ROAD, LEFT INTO GLADYS MANZI ROAD, ARCHIE GUMEDE DRIVE, RIGHT INTO SKHUMBUZO NGWENYA ROAD, RIGHT INTO GLADYS MANZI ROAD, ARCHIE GUMEDE DRIVE, RIGHT INTO SKHUMBUZO NGWENYA ROAD, RIGHT INTO BAKEWELL, TURNBULL INTO GRANGE & WESTGATE TAXI RANK IN WHITE ROAD. PICKING AND DROPPING PASSENGERS ON DESIGNATED SPOTS ALONG THE ROUTE TO AND FROM MKHONDENI.		

	transport Department: Transport Province of KwaZulu-Natal		GAZETTE LGKZNG47-2024-FEB REGION: ALL
1)	Application Number: APP0170679	2)	Gazette Number: LGKZNG47-2024-FEB
3)	Applicant: C HLONGWANE ID NO. 6008155661082 Association: GRANGE AND WESTGATE TAXI ASSOCIATION	4)	Applicant Address: SHENSTONE FARM THORNVILLE PIETERMARITZBURG 3201
5)	Existing Licence Holder: NOT APPLICABLE ID NO. NOT APPLICABLE	6)	Existing Licence Holder Address: NOT APPLICABLE
7)	Type of application: NEW OPERATING LICENCE	8)	Operating Licence Number: NOTAVAILABLE
9)	Vehicle Type: MINIBUS	10)	1 X 13 (SEATED) + 0 (STANDING)
11)	Region: UMGUNGUNDLOVU		
12.1	KZNNRCBC601NS122655 - Grange Taxi rank to Mkhondeni and return. ROUTE 1: GRANGE TO MKHONDENI FROM GRANGE TAXI RANK IN WHITE ROAD, TURN RIGHT INTO TURNBULL, RIGHT INTO BAKEWELL, LEFT INTO SKHUMBUZO NGWENYA ROAD, TURN LEFT INTO UNNAMED ROAD, RIGHT INTO CORBETT, JORDAAN ROAD, UNNAMED ROAD, TOWNING ROAD, RIGHT INTO WHITE ROAD, LEFT INTO REGGIE HADEBE, TRAVEL FOR 6 KMS TURN RIGHT INTO UNNAMED ROAD INTO SHENSTONE FARM, BACK TO REGGIE HADEBE ROAD, TURN RIGHT INTO GLADYS MANZI ROAD, RIGHT INTO OLD FIELD ROAD, LEFT INTO HAWORTH ROAD, RIGHT INTO YARBOROUGH ROAD, LEFT INTO SHORSTONE RETREAT ROAD, LEFT INTO HALSTED ROAD, LEFT INTO CB DOWNES ROAD, LEFT INTO GLADYS MANZI ROAD, ARCHIE GUMEDE DRIVE, RIGHT INTO SKHUMBUZO NGWENYA ROAD, RIGHT INTO BAKEWELL, TURNBULL INTO GRANGE & WESTGATE TAXI RANK IN WHITE ROAD. PICKING AND DROPPING PASSENGERS ON DESIGNATED SPOTS ALONG THE ROUTE TO AND FROM MKHONDENI.		

	transport		GAZETTE		
Q	Department:		LGKZNG47-2024-FEB		
	Transport				
	Province of KwaZulu-Natal		REGION: ALL		
1)	Application Number: APP0170711	2)	Gazette Number: LGKZNG47-2024-FEB		
3)	Applicant: GZ MJWENI ID NO. 7005165653082 Association: IZINGOLWENI TAXI OWNERS ASSOCIATION	4)	Applicant Address: P O BOX 300 IZINGOLWENI		
5)	Existing Licence Holder: NOT APPLICABLE ID NO. NOT APPLICABLE	6)	4260 Existing Licence Holder Address: NOT APPLICABLE		
7)	Type of application: NEW OPERATING LICENCE	8)	Operating Licence Number: LGKZN1003001296		
9)	Vehicle Type: MINIBUS	10)	1 X 15 (SEATED) + 0 (STANDING)		
11)	Region: UGU-OGWINI				
12.1	21008S21008S00050687 - IZINGOLWENI TO EDEN STORE FROM IZINGOLWENI TAXI RANK TAKE P284 TO EDEN STORE APPRO REVERSE.	VED TAXI RANK	. OFFLOAD, LOAD AND RETURN ALONG THE FORWARD ROUTE IN		
12.2	21008S21008S00050732 - FROM IZINGOLWENI TAXI RANK TAKE P284, TURN LEFT TO P57 ROAD AND INTO BIZANA TAXI RANK. OFFLOAD, LOAD AND RETURN ALONG THE FORWARD ROUTE IN REVERSE.				
12.3	21008S21008S00050736 - IZINGOLWENI TO ORIBI FLATS				
	FROM IZINGOLWENI TAXI RANK TURN TO N2-22 ORIBI FLATS AND RETURN ALONG THE SAME ROUTE.				
12.4	21008S2100HE10050765 - IZINGOLWENI TO PORT SHEPSTONE TAXI	RANK.			
	FROM IZINGOLWENI TAXI RANK TAKE P284, THEN TURN LEFT TO N2 THE SAME ROUTE.	2-22 STRAIGHT	THROUGH TO PORT SHEPSTONE TAXI RANK AND RETURN ALONG		
12.5	21008S21008S00050769 - IZINGOLWENI TO THONJENI / MAHLABATH	INI.			
	FROM IZINGOLWENI TAXI RANK, TURN LEFT TO N2-22, TURN RIGHT	TO D860 TO TH	ONJENI / MAHLABATHINI AND RETURN ALONG THE SAME ROUTE.		
12.6	21008S21008S00050773 - IZINGOLWENI TO THUNGWA TAXI RANK.				
	FROM IZINGOLWENI TAXI RANK TURN LEFT TO N2-22, TURN RIGHT FORWARD ROUTE IN REVERSE.	TO D1084 TO TH	IUNGWA TAXI RANK. OFFLOAD, LOAD AND RETURN ALONG THE		
12.7	2209WC2209WC00050609 - IZINGOLWENI TO GCILIMA BAMBULA				
	FROM APPROVED TAXI RANK IN IZINGOLWENI, INTO P284. PROCEEL P732 ROAD TO GCILIMA TAXI RANK, OFFLOAD, LOAD AND RETURN /				
12.8	22064C2206LS10050681 - IZINGOLWENI TO CHIBINI				
	FROM APPROVED TAXI RANK IN IZINGOLWENI TURN RIGHT INTO P2 RETURN ALONG THE FORWARD ROUTE IN REVERSE.	84,INTO N2,TUF	N LEFT INTO P58, TO CHIBINI TAXI RANK. OFF LOAD, LOAD AND		
12.9	21008S21004R10050684 - IZINGOLWENI TO DURBAN				
	FROM APPROVED TAXI RANK IN IZINGOLWENI, TURN LEFT INTO N2- RANK. OFFLOAD, LOAD AND RETURN ALONG THE FORWARD ROUT		LEFT INTO M4. PROCEED ALONG M4 TO DURBAN APPROVED TAXI		
12.10	21008S21008S00050709 - IZINGOLWENI RURAL TO HARDING				
	FROM IZINGOLWENI TAXI RANK TURN LEFT TO N2-22.PROCEED ALC FORWARD ROUTE IN REVERSE.	DNG N2-22 INTO	HARDING TAXI RANK.OFFLOAD, LOAD AND RETURN ALONG THE		
12.11	21008S21008S00050719 - IZINGOLWENI TO MARGATE				
	FROM IZINGOLWENI TAXI RANK TAKE P284 AND TURN LEFT TO P732 ROUTE.	2 AND STRAIGH	T TO MARGATE TAXI RANK AND RETURN ALONG THE SAME		

		transport Department: Transport Province of KwaZulu-Natal		GAZETTE LGKZNG47-2024-FEB REGION: ALL
1)	Application Nur	nber: APP0170690	2)	Gazette Number: LGKZNG47-2024-FEB
3)	Applicant: SE M ID NO. 7812265 Association: GF		4)	Applicant Address: 6090 PHASE 4 FRANCE LOCATION PIETERMARITZBURG
5)	Existing Licence ID NO. NOT APF	e Holder: NOT APPLICABLE LICABLE	6)	3201 Existing Licence Holder Address: NOT APPLICABLE
7)	Type of applicat	tion: NEW OPERATING LICENCE	8)	Operating Licence Number: NOTAVAILABLE
9) 11)	Vehicle Type: M Region: UMGUN		10)	1 X 15 (SEATED) + 0 (STANDING)
12.1	ROUTE 1: GRAN FROM GRANGE LEFT INTO UNN REGGIE HADEB INTO GLADYS M RETREAT ROAD	AMED ROAD, RIGHT INTO CÓRBETT, JORDAAN ROAD, E, TRAVEL FOR 6 KMS TURN RIGHT INTO UNNAMED R IANZI ROAD, RIGHT INTO OLD FIELD ROAD, LEFT INTO , LEFT INTO HALSTED ROAD, LEFT INTO CB DOWNES	UNNAMED RO OAD INTO SH HAWORTH R ROAD, LEFT I	NTO BAKEWELL, LEFT INTO SKHUMBUZO NGWENYA ROAD, TURN DAD, TOWNING ROAD, RIGHT INTO WHITE ROAD, LEFT INTO ENSTONE FARM, BACK TO REGGIE HADEBE ROAD, TURN RIGHT DAD, RIGHT INTO YARBOROUGH ROAD, LEFT INTO SHORTS NTO GLADYS MANZI INTO RAVEWELL TIPNPILLI INTO CRANCE & WESTCATE TAYL

RED REAL ROAD, LEFT INTO HALS LED ROAD, LEFT INTO US DOWNES ROAD, LEFT INTO BLADYS WINAU ROAD, ARCHIE GUMEDE DRIVE, RIGHT INTO SKHUMBUZD NOWENYA ROAD, RIGHT INTO BAKEWELL, TURNBULL INTO GRANGE & WESTGATE TAXI RANK IN WHITE ROAD. PICKING AND DROPPING PASSENGERS ON DESIGNATED SPOTS ALONG THE ROUTE TO AND FROM MKHONDENI.

	transport Department: Transport Province of KwaZulu-Natal		GAZETTE LGKZNG47-2024-FEB REGION: ALL	
1)	Application Number: APP0170693	2)	Gazette Number: LGKZNG47-2024-FEB	
3)	Applicant: SS NDLELA ID NO. 7005235488089 Association: GRANGE AND WESTGATE TAXI ASSOCIATION	4)	Applicant Address: SC 307 SHENSTONE FARM THORNVILLE PIETERMARITZBURG 3200	
5)	Existing Licence Holder: NOT APPLICABLE ID NO. NOT APPLICABLE	6)	Existing Licence Holder Address: NOT APPLICABLE	
7)	Type of application: NEW OPERATING LICENCE	8)	Operating Licence Number: NOTAVAILABLE	
9)	Vehicle Type: MINIBUS	10)	1 X 14 (SEATED) + 0 (STANDING)	
11)	Region: UMGUNGUNDLOVU			
12.1	1 KZNNRCBC601NS122655 - Grange Taxi rank to Mkhondeni and return. ROUTE 1: GRANGE TO MKHONDENI FROM GRANGE TAXI RANK IN WHITE ROAD, TURN RIGHT INTO TURNBULL, RIGHT INTO BAKEWELL, LEFT INTO SKHUMBUZO NGWENYA ROAD, TURN LEFT INTO UNNAMED ROAD, RIGHT INTO CORBETT, JORDAAN ROAD, UNNAMED ROAD, TOWNING ROAD, RIGHT INTO WHITE ROAD, LEFT INTO REGGIE HADEBE, TRAVEL FOR 6 KMS TURN RIGHT INTO UNNAMED ROAD INTO SHENSTONE FARM, BACK TO REGGIE HADEBE ROAD, TURN RIGHT INTO GLADYS MANZI ROAD, RIGHT INTO UD FIELD ROAD, LEFT INTO HAWORTH ROAD, RIGHT INTO YARBOROUGH ROAD, LEFT INTO SHORTS RETREAT ROAD, LEFT INTO HALSTED ROAD, LEFT INTO CB DOWNES ROAD, LEFT INTO GLADYS MANZI ROAD, ARCHIE GUMEDE DRIVE, RIGHT INTO SKHUMBUZO NGWENYA ROAD, RIGHT INTO BAKEWELL, TURNBULL INTO GRANGE & WESTGATE TAXI RANK IN WHITE ROAD. PICKING AND DROPPING PASSENGERS ON DESIGNATED SPOTS ALONG THE ROUTE TO AND FROM MKHONDENI.			

				0 A 7F77F	
3		transport		GAZETTE	
4		Department: Transport		LGKZNG47-2024-FEB	
4	ALL SALES	Province of KwaZulu-Natal		REGION: ALL	
1)	Application Nun	nber: APP0170725	2)	Gazette Number: LGKZNG47-2024-FEB	
3)	Applicant: KR N ID NO. 90012355 Association: MT		4)	Applicant Address: MATHULINI TRIBAL AUTHORITY NYANGWINI AREA HIBBERDENE 4220	
5)	Existing Licence ID NO. 62102455	e Holder: SM DLAMINI 512081	6)	Existing Licence Holder Address: P.O BOX 23232 ISIPINGO	
	Town of condition		-	4110	
7)			8)	Operating Licence Number: LGKZN1003001098	
9) 11)	Vehicle Type: M Region: UGU-O		10)	1 X 15 (SEATED) + 0 (STANDING)	
12,1		0047684 - MTWALUME TO PORT SHEPSTONE			
	1.2 FROM MTWALUME TAXI RANK, ALONG OLD MAIN ROAD PORT SHEPSTONE AND HIBBERDENE TURN LEFT INTO HIBBERDENE SPAR TAXI RANK DROP AND PICK UP THEN TURN LEFT INTO PORT SHEPSTONE OLD MAIN ROAD ALONG RIGHT TURN INTO BAISLY STREET RIGHT TURN INTO CONNOR STREET ALONG LEFT TURN INTO REYNOLD STREET ALONG LEFT TURN INTO NELSON MANDELA AVENUE ALONG RIGHT TURN INTO PORT SHEPSTONE TAXI RANK. -OR-				
	ALONG OLD MA	IN ROAD, RIGHT TURN INTO ANGLICAN CHURCH ROAD ALO NE TAXI RANK OR ALONG MARBURGH ROAD INTO FACTOR	NG LEFT	TURN INTO NELSON MANDELA AVENUE ALONG RIGHT TURN INTO	
12.2		0047687 - MTWALUME TO HIBBERDENE	IES DRC	P AND FICK BACK INTO FORT SHEPSTONETAXI RAINK.	
	ALONG MTWALUME TAXI RANK TO HIBBERDENE LEFT TURN INTO UMZINTO OLD MAIN ROAD, RIGHT TURN INTO MTWALUME STATION 79 RIGHT TURN INTO N2 FREEWAY ALONG LEFT TURN INTO HIBBERDENE SPAR TAXI RANK.				
12.3	22064C22063U00047688 - 1.7 FROM MTWALUME TAXI RANK TO UMZUMBE				
	STORE PICK AN	ALONG ISIPOFU ROAD P73 ALONG LEFT TURN INTO PEAKSTONE D895, ALONG LEFT TURN MSWILILI D946, ALONG RETURN FROM KWAHLONGWA STORE PICK AND DROP BACK TO MORRISONS CLINIC TAXI RANK D949 LEFT TURN INTO ETSHENI D950 PICK AND DROP ALONG KWAHLONGWA TRIBAL AUTHORITY TO HIBBERDENE.			
	ALONG KWAHLO	ONGWA TRIBAL AUTHORITY ROAD RIGHT TURN INTO PORT O CONNOR STREET ALONG RIGHT TURN TO REYNOLD STRE		ONE OLD MAIN ROAD RIGHT TURN INTO BAISLY STREET ALONG NG LEFT TURN TO PORT SHEPSTONE TAXI RANK.	
	RETURN JOURN	IEY ROUTES AS ABOVE. ALL LOCAL ROUTES DROP AND PICK U	PS		
12.4		0049100 - MTWALUME TO PORT SHEPSTONE	10.		
	FROM MTWALUME TAXI RANK, ALONG ISIPOFU ROAD TO OLD MAIN ROAD (PORT SHEPSTONE AND HIBBERDENE) LEFT INTO HIBBERDENE SPAR TAXI RANK (DROP AND PICK UP) LEFT INTO PORT SHEPSTONE OLD MAIN ROAD, TURN RIGHT INTO BAISLY STREET, RIGHT INTO CONNOR STREET, LEFT INTO REYNOLD STREET, LEFT INTO NELSON MANDELA AVENUE, RIGHT INTO PORT SHEPSTONE TAXI RANK. OR ALONG MAIN ROAD, RIGHT INTO ANGLICAN CHURCH ROAD, LEFT INTO NELSON MANDELA AVENUE, RIGHT INTO PORT SHEPSTONE TAXI RANK.				
	OR ALONG MARBUR	RGH ROAD INTO INDUSTRIAL AREA, DROP AND PICK AND RI	ETURN I	NTO PORT SHEPSTONE TAXI RANK ALONG THE SAME ROUTE.	
	RETURN JOURNEY ALONG NELSON MANDELA AVENUE RIGHT INTO REYNOLD STREET, LEFT INTO ACKEN STREET LEFT INTO DURBAN OLD MAIN ROAD TO HIBBERDENE AND INTO ISIPOFU OLD MAIN ROAD TO UMZUMBE MAGESTERIAL DISTRICT COURT AT TURTON INTO MTWALUME TAXI RANK.				
		OFU ROAD TO MABHELENI SHAYA MOYA TAXI RANK, DROP	AND PIC	K UP, AND RETURN TO MTWALUME TAXI RANK.	
	OR FROM MTWALUME TAXI RANK ALONG KWAHLONGWA TRIBAL AUTHORITY ROAD, RIGHT INTO PORT SHEPSTONE OLD MAIN ROAD, RIGHT INTO BAISLY STREET, LEFT INTO CONNOR STREET ALONG RIGHT INTO REYNOLD STREET INTO PORT SHEPSTONE TAXI RANK AND RETURN ALONG SAME ROUTE INTO REVERSE.				

		transport		GAZETTE	
- 27		Department:		LGKZNG47-2024-FEB	
2		Transport			
	Allowing Sum	Province of KwaZulu-Natal		REGION: ALL	
1)	Application Nur	mber: APP0170707	2)	Gazette Number: LGKZNG47-2024-FEB	
3)	Applicant: MM I ID NO. 6801215 Association: PI		4)	Applicant Address: 20859 TSHELIMNYAMA RD TSHELIMNYAMA PINETOWN 3610	
5)	Existing Licenc ID NO. 4603290	e Holder: LE ZULU 438081	6)	Existing Licence Holder Address: 5 NIGELLA ROAD PINETOWN 3610	
7)	Type of applica	tion: NORMAL TRANSFER	8)	Operating Licence Number: LGKZN1503002934	
9)	Vehicle Type: N		10)	1 X 15 (SEATED) + 0 (STANDING)	
11)	Region: DURBA	AN WEST			
12.1	FROM HILL STR OFF RAMP TO U UMZIMKULU, YO STRAIGHT INTO	JMLAAS ROAD, PASS ROUTE F76, JOIN THORNVILLE ROAD DU CAN TURN TO IXOPO TAXI RANK, IF THERE ARE SOME) UMZIMKULU AND RETURN EMPTY.	, AT THO	T TO OLD MAIN ROAD M13 R103 ARTHUR HOPEWELL HIGHWAY N3, RNVILLE JUNCTION, TURN LEFT TO JOIN ROUTE R56, STRAIGHT TO SERS TO BE DROPPED AT IXOPO IF NOT THEN CONTINUE	
12.2	FROM HILL STR	2206RK2206A010047464 - PINETOWN TO IXOPO FROM HILL STREET TAXI RANK TO IXOPO, SAME ROUTE AS RICHMOND, BUT JOIN ROUTE R56 TO IXOPO, STRAIGHT, TURN LEFT TO D575, RICHMOND, AND RETURN EMPTY USING THE SAME ROUTE.			
12.3	FROM HILL STR JOINING VIA CA	2206RK2206A010047465 - PINETOWN TO RICHMOND NU FROM HILL STREET TAXI RANK TO RICHMOND, JOIN ANDERSON ROAD, TURN LEFT TO OLD MAIN ROAD, RIGHT M13 ARTHUR HOPEWELL HIGHWAY, JOINING VIA CATO RIDGE, BACK TO N3 CAMPERDOWN OFF RAMP TO UMLAAS ROAD, TURN LEFT, JOIN THORNVILLE ROAD, TURN LEFT TO ROUTE R56, STRAIGHT INTO RICHMOND TAXI RANK AND RETURN EMPTY.			
12.4	FROM HILL STR P385, LEFT TO F PASS NAGLE D	2206RK2100CV10047466 - PINETOWN TO SWAYIMANE FROM HILL STREET TAXI RANK TO SWAYIMANE, RIGHT TO ANDERSON ROAD, LEFT TO OLD MAIN ROAD, RIGHT TO M13 AND JOIN N3 OFF RAMP TO P385, LEFT TO P245 BECOMING P1-3, RIGHT TO P243 (EDDY HAGAN DRIVE) RIGHT TO P243 (REDNOR GARAGE) LEFT TO UMSUNDUZI ROAD NO. 9 PASS NAGLE DAM, PASS UMBHAVA P423, PASS ESIKHALENI STORE,KWA SWAYIMANE PASS BRIAN HILL STORE EMTULWA, NJENGABANTU, FOWNLEASE AND LEFT TO R614 LEFT TO R614 LEFT TO WARTBURG (SWAYIMANE) TAXI RANK AND RETURN ON THE SAME ROUTE.			
12.5	FROM PINETOW	2206RK2202CW10047468 - PINETOWN TO IMPENDLE NU FROM PINETOWN TO IMPENDLE LEFT TO PINE STREET, TURN RIGHT INTO EDENDALE ROAD, KWAVULISAKA, GEZUBUSO, TAYLORS HALL			
12.6		OSTON, TURN RIGHT INTO NEW FOUR CENT, RIGHT UP TO	IMPEND	LE AND RETURN EMPTY.	
	FROM HILL STR			UTE, THEN TURN RIGHT TO CHURCH STREET, JOIN GREYTOWN	
12.7		0047457 - PINETOWN TO PIETERMARITZBURG			
	FROM HILL STREET TAXI TO PIETERMARITZBURG, JOIN ANDERSON ROAD, TURN LEFT INTO OLD MAIN ROAD, TURN RIGHT INTO M13 UP TO ARTHUR HOPEWELL HIGHWAY N3, VIA CATO RIDGE, BACK ON N3 (DROPPING OFF A CAMPERDOWN, BACK ONTO N3 UMLAAS ROAD, ASHBURTON, N3 TO PIETERMARIZBURG, OFF RAMP TO CHURCH STREET, TURN RIGHT INTO AEST STREET, TURN LEFT INTO PIETERMARIZ STREET, RIGHT UP TO PINE STREET, DROP OFF AND RETURN EMPTY. TURN LEFT INTO CHURCH STREET, TURN RIGHT INTO CHAPEL STREET, BURGER STREET, PRINCE ALFRED STREET, JOIN COMMERCIAL ROAD, JOIN DURBAN ROAD, BACK TO N3, AGAIN M13, OLD MAIN ROAD, OFF RAMP TO POLO PONY, BACK TO ARTHUR HOPEWELL HIGHWAY, M14 R103 OLD MAIN ROAD, OFF TO EMBERTON, JOIN OLD MAIN ROAD M13, GILLITS MAYTIME, OFF RAMP TO KLOOF, BACK TO M13 R103 OLD MAIN ROAD PINETOWN.				
12.8	2206RK2100D51	10047459 - PINETOWN TO MATATIELE			
	FROM HILL STREET TAXI RANK TO MATATIELE, SAME ROUTE AS UMZIMKULU, TURN LEFT M13, N3 THEN CLYDALE, BISSA, KWAMAGELELA KOKSTAD, JOIN N2 STRAIGHT TO MATATIELE AND RETURN EMPTY.				

		transport Department: Transport Province of KwaZulu-Natal		GAZETTE LGKZNG47-2024-FEB REGION: ALL
1)	Application Nur	nber: APP0170684	2)	Gazette Number: LGKZNG47-2024-FEB
3)	Applicant: MM 2 ID NO. 71012156 Association: GF		4)	Applicant Address: 6888 FOXHILL PIETERMARITZBURG 3201
5)	Existing Licence ID NO. NOT APP	e Holder: NOT APPLICABLE PLICABLE	6)	Existing Licence Holder Address: NOT APPLICABLE
7)	Type of applicat	tion: NEW OPERATING LICENCE	8)	Operating Licence Number: NOTAVAILABLE
9)	Vehicle Type: M	INIBUS	10)	1 X 15 (SEATED) + 0 (STANDING)
11)	Region: UMGUN	IGUNDLOVU		
12.1	KZNNRCBC601NS122655 - Grange Taxi rank to Mkhondeni and return. ROUTE 1: GRANGE TO MKHONDENI FROM GRANGE TAXI RANK IN WHITE ROAD, TURN RIGHT INTO TURNBULL, RIGHT INTO BAKEWELL, LEFT INTO SKHUMBUZO NGWENYA ROAD, TURN LEFT INTO UNNAMED ROAD, RIGHT INTO CORBETT, JORDAAN ROAD, UNNAMED ROAD, TOWNING ROAD, RIGHT INTO WHITE ROAD, LEFT INTO REGGIE HADEBE, TRAVEL FOR 6 KMS TURN RIGHT INTO UNNAMED ROAD INTO SHENSTONE FARM, BACK TO REGGIE HADEBE ROAD, TURN RIGHT INTO GLADYS MANZI ROAD, RIGHT INTO OLD FIELD ROAD, LEFT INTO HAWORTH ROAD, RIGHT INTO YARBOROUGH ROAD, LEFT INTO SHORTS RETREAT ROAD, LEFT INTO HALSTED ROAD, LEFT INTO SDOWNES ROAD, LEFT INTO GLADYS MANZI ROAD, ARCHIE GUMEDE DRIVE, RIGHT INTO SKHUMBUZO NGWENYA ROAD, LEFT INTO GALDYS MANZI ROAD, ARCHIE GUMEDE DRIVE, RIGHT INTO SKHUMBUZO NGWENYA ROAD, LEFT INTO BAKEWELL, TURN DIGHT INTO RANK IN WHITE ROAD. PICKING AND DROPPING PASSENGERS ON DESIGNATED SPOTS ALONG THE ROUTE TO AND FROM MKHONDENI.			

	transport Department: Transport Province of KwaZulu-Natal		GAZETTE LGKZNG47-2024-FEB REGION: ALL		
1) 3)	Application Number: APP0170743 Applicant: WT NDWANDWE ID NO. 7205135292082 Association: MOLWENI WYEBANK TAXI ASSOCIATION	2) 4)	Gazette Number: LGKZNG47-2024-FEB Applicant Address: 5 UJOJO ROAD KLOOF DURBAN KWA-ZULU NATAL 3610		
5)	Existing Licence Holder: NOT APPLICABLE ID NO. NOT APPLICABLE	6)	Existing Licence Holder Address: NOT APPLICABLE		
7)	Type of application: NEW OPERATING LICENCE	8)	Operating Licence Number: LGKZN1503000611		
9)	Vehicle Type: MINIBUS TAXI	10)	1 X 9-16 (SEATED) + 0 (STANDING)		
11)	Region: DURBAN WEST				
12.1	2206O52206NE00047574 - CHARTER SERVICE.				
12.2	FROM MOLWENI TAXI RANK TO POINT WITHIN THE PROVINCE OF 22060522060Y00047572 - MOLWENI TO HILLCREST.	KZN ONLY,NO PIC	KING UP OR SETTING OF PASSENGERS AT EN ROUTE.		
12.2	FROM MOLWENI TAXI RANK TURN RIGHT TO INANDA ROAD AND TI				
	AND THEN TURN BACK AT ASHLEY DRIVE TO HILLCREST TAXI RAN				
12.3	2206O52206PE00047575 - MOLWENI TO WATERFALL.				
	FROM MOLWENI TAXI RANK, TURN RIGHT TO INANDA ROAD AND T RIGHT INTO INANDA ROAD AND DRIVE INTO WATERFALL TAXI RAN				
12.4	2206NE2206RK00047577 - HILLCREST TO PINETOWN.				
	FROM HILLCREST TAXI RANK LEFT INANDA ROAD, LEFT OLD MAIN RIGHT TO ANDERSON ROAD AND INTO ANDERSON ROAD TAXI RAI				
12.5	22060522060Y00047578 - MOLWENI TO KLOOF.		TO HILLOREST TAXI RAINK.		
	FROM MOLWENI TAXI RANK TURN RIGHT TO INANDA ROAD AND TURN LEFT TO LINK ROAD AND TURN RIGHT INTO BRIDLE ROAD AND PROCEED PAST KRANSKLOOF NATURE RESERVE PROCEED ON KLOOF FALLS ROAD INTO CHURCH ROAD TURN RIGHT INTO OLD MAIN ROAD INTO VILLAGE SHOPPING CENTRE AND RETURN.				
12.6	2206O52206LS00047579 - MOLWENI TO DURBAN.				
	FROM MOLWENI TAXI RANK TURN RIGHT TO INANDA ROAD, LEFT OLD MAIN ROAD THEN TURN LEFT INTO M13 AND LEFT INTO N3 AT PARADISE VALLEY AND PROCEED INTO DURBAN, TURN LEFT INTO BEREA ROAD NORTH, INTO OLD DUTCH ROAD, TURN RIGHT INTO MARKET ROAD, RIGHT INTO UNIVERSITY AVENUE, RIGHT TO LANCERS ROAD, RIGHT INTO WILLS ROAD PROCEED INTO THE ALLOCATED TAXI RANK.				
	RETURN.				
	FROM WILLS ROAD TAXI RANK, RIGHT INTO WARWICK AVENUE / PROCEED DIRECTLY TO THE WESTERN FREEWAY (N3) AND RETURN DIRECTION.	RN TO MOLWENI			
12.7	2206OZ2206PA00047581 - WYEBANK TO NEW GERMANY - PINETOW				
	FROM WYEBANK TAXI RANK TURN LEFT TO HILLTOP ROAD, AND TURN LEFT INTO CRESCENT THEN TURN RIGHT INTO HILLTOP ROAD, TURN RIGHT INTO WYEBANK ROAD, AND TURN LEFT INTO GLAMIS ROAD, THEN CROSS INTO SANDER ROAD AND TURN LEFT INTO CONVENTRY AVENUE AND LEFT INTO SHEPSTONE ROAD, RIGHT INTO BLASE ROAD AND TURN RIGHT INTO CHELSEA AVENUE AND LEFT INTO ESCOM ROAD, LEFT VALLEY VIEW ROAD, RIGHT INTO LENNER ROAD, LEFT INTO FALCON ROAD, RIGHT INTO OTTO VOLEK ROAD, THEN PROCEED ON STAPLETON ROAD, RIGHT INTO OLD MAIN ROAD, RIGHT INTO SCOM ROAD, LEFT INTO SUFFERT STREET, RIGHT INTO MSON STREET, RIGHT INTO OPPENHEIMER STREET, LEFT INTO DEVON ROAD RIGHT INTO OPPENHEIMER STREET, RIGHT INTO BUSSON STREET, RIGHT INTO MANDAD, LEFT INTO HENWOOD ROAD AND TURN AROUND ON HENWOOD ROAD TO REJOIN CHERRY ROAD, LEFT INTO CHERRY ROAD, LEFT INTO HENWOOD ROAD AND TURN AROUND ON HENWOOD ROAD TO REJOIN CHERRY ROAD, LEFT INTO CHERRY ROAD, LEFT INTO MANORS ROAD, LEFT INTO HALIFAX ROAD, THEN PROCEED ON MOODIE STREET, RIGHT INTO MILL STREET THEN JOIN ANDERSON ROAD AND RANK AT ANDERSON ROAD TAXI RANK AND RETURN KALONG THE SAME ROUTE.				
12.8	2206OZ2206RK00047582 - WYEBANK TO PINETOWN.				
	8.1 FROM WYEBANK TAXI RANK TURN LEFT TO CIRCLE DRIVE, PRO AND TURN RIGHT INTO ALMOND AVENUE AND RIGHT INTO ALOE A RIGHT INTO WYEBANK ROAD AND TURN RIGHT INTO THUTHUKA D ROAD RIGHT MDONI CRESCENT, LEFT UMUNGA ROAD, RIGHT WYE PIRRIE CRESCENT AND RIGHT INTO GLAMIS ROAD THEN TURN RIG STREET, TURN RIGHT INTO CAMPBELL ROAD WHICH BECOMES GL ROAD INTO ANDERSON ROAD TAXI RANK AND RETURN BY THE SA	AVENUE AND LEFT PRIVE AND LEFT IN BANK ROAD THEN GHT INTO BOSSE LENUGIE ROAD AN	FINTO CHERRY ROAD, AND TURN RIGHT INTO CIRCLE DRIVE AND NTO WYEBANK ROAD, RIGHT INTO UMUNGA ROAD, LEFT UMUNGA I TURN LEFT INTO GLAMIS ROAD AND TURN RIGHT INTO GORDON STREET AND RIGHT INTO BOHMER ROAD CROSS INTO HIGH ID TURN RIGHT INTO KINGS ROAD AND LEFT INTO ANDERSON		
	8.2 FROM WYBANK TAXI RANK TURN LEFT INTO UMUNGA ROAD, TH AND LEFT INTO WYBANK ROAD AND RIGHT INTO THUTHUKA DRIVI BOSSE STREET, RIGHT INTO BOHMER ROAD THEN CROSS INTO HI INTO BEARE DRIVE, CROSS TO JOIN FAIRVIEW CRESCENT AND RIC AND LEFT INTO MANORS ROAD, TURN RIGHT INTO GLENUGIE ROA ANDERSON ROAD TAXI RANK AND RETURN BY THE SAME ROUTE	E AND LEFT INTO IGH SREET AND R 3HT INTO FERNLE D AND TURN RIGI	WYBANK ROAD, THEN LEFT INTO GLAMIS ROAD, TURN RIGHT INTO IGHT INTO MANORS ROAD AND RIGHT INTO DOONE ROAD, LEFT EIGH ROAD LEFT INTO TYRONE SPY, RIGHT INTO PADFIELD ROAD HT INTO KINGS ROAD AND LEFT INTO ANDERSON ROAD INTO		
	8.3 FROM WYBANK TAXI RANK TURN RIGHT INTO DAHLIA DRIVE, RI WYBANK ROAD, RIGHT INTO MARIEVALE DRIVE AND TURN RIGHT I PROCEED INTO KLOOFLANDS ROAD AND LEFT INTO BUCKINGHAM ROAD, LEFT INTO DOUGLAS ROAD AND TURN LEFT INTO KLOOF FA RIGHT INTO CHURCH ROAD, PROCEED TO WILLINGDON AVENUE T INTO VILLAGE ROAD LEFT INTO M13 AND TURN LEFT INTO OLD MA RETURN BY THE SAME ROUTE TO WYBANK TAXI RANK.	NTO KRANTZVIEV I ROAD AND LEFT ALLS ROAD AND F URN RIGHT INTO	V ROAD AND TURN LEFT INTO EDWIN SWALES ROAD AND INTO EMOLWENI ROAD AND RIGHT INTO DAN PIENAAR RIGHT INTO IMPANGELE ROAD, TURN LEFT INTO ABELIA ROAD AND PIONEER ROAD, PROCEED INTO OLD MAIN ROAD, AND TURN LEFT		

		transport Department: Transport Province of KwaZulu-Natal	GAZETTE LGKZNG47-2024-FEB REGION: ALL
12.9		0049196 - WYEBANK AND WESTMEAD.	
	RIGHT INTO WY ROAD, HILLCLIM ROAD, TURN LE TURN RIGHT INT	EBANK ROAD, PROCEED TO PIONEER ROAD, T IB ROAD INTO GOODWOOD ROAD, PROCEED T FT INTO SUKUZA ROAD, TURN RIGHT INTO KY TO ALBERT ROAD, TURN LEFT INTO WESTMEA	PROCEED TO UMGABABA ROAD AND TURN BACK BY THE SAME ROAD AND TURN 'URN LEFT INTO M13 AND RIGHT INTO RICHMOND ROAD, TURN RIGHT TO TRAFFORD TO P.M.C. GROUP AND RETURN BY THE SAME ROUTE AND TURN RIGHT INTO HILLCLIMB LAMI ROAD, TURN LEFT INTO CIRCUIT ROAD AND TURN LEFT INTO MALCOLM ROAD, D ROAD AND TURN LEFT INTO CIRCUIT ROAD AND TURN LEFT INTO MALCOLM ROAD, AXI RANK AND RETURN TO WYEBANK ALONG THE SAME ROUTE.
12.10	2206OZ21004R0	0049197 - WYEBANK TO DURBAN.	
	FROM MOLWENI TAXI RANK PROCEED BY WYBANK ROAD, TURN LEFT INTO GLAMIS ROAD, CROSS TO SANDER ROAD, TURN LEFT INTO CONVENTRY AVENUE, TURN RIGHT INTO SHEPSTONE ROAD, TURN LEFT INTO OLD MAIN ROAD, TURN RIGHT INTO STAPLETON ROAD, LEFT INTO MI3 JOIN N3 TOWARDS DURBAN, LEFT INTO BEREA ROAD NORTH, PROCEED TO JOIN OLD DUTCH ROAD, RIGHT INTO MARKET ROAD, RIGHT INTO UNIVERSITY AVENUE, RIGHT INTO LANCERS LANE, RIGHT INTO WILLS ROAD AND RANK AT WILLS ROAD TAXI RANK. RETURN ALONG WARWICK AVENUE/MARKET ROAD, LEFT INTO WESTREFT, LEFT INTO RUSSEL STREET AND PROCEED DIRECTLY INTO WESTERN FREEWAY (N3)AND RETURN TO MOLWEN TAXI RANKALONG THE SAME ROUTE IN THE OPPOSITE DIRECTION.		
12.11	2206RK2206RK0	0047568 - MOLWENI TO PINETOWN	
		13 PROCEED AND TURN LEFT INTO OLD MAIN	ID PROCEED PASS WATERFALL TO HILLCREST THEN TURN LEFT TO OLD MAIN ROAD ROAD AND TURN RIGHT TO ANDERSON RD. INTO ANDERSON RD. TAXI RANK AND
12.12	2206RK2206RK0	0047569 - MOLWENI TO NEW GERMANY	
	MAIN ROAD IN P	PINETOWN AND TURN LEFT TO GLENUGIE RD.	ROCEED TURN LEFT OLD MAIN RD. AND TURN LEFT TO M13 AND TURN LEFT TO OLD AND THEN TURN RIGHT TO LAUTH ROAD AND TURN LEFT TO CROMPTON STREET AND I AROUND AND RETURN BY THE SAME ROUTE.
12.13	2206RK2206R40	0047571 - MOLWENI TO WESTMEAD.	
			N LEFT OLD MAIN ROAD AND TURN LEFT TO M13 TURN RIGHT TO RICHMOND ROAD ALEXANDER ROAD AND RETURN BY THE SAME ROUTE.

	transport Department: Transport Province of KwaZulu-Natal		GAZETTE LGKZNG47-2024-FEB REGION: ALL
1)	Application Number: APP0170744	2)	Gazette Number: LGKZNG47-2024-FEB
3)	Applicant: ES NDLOVU ID NO. 5406065369088 Association: INANDA-CROSSROADS TAXI ASSOCIATION	4)	Applicant Address: 29 CANBERRA AVENUE REDHILL PINETOWN 4051
5)	Existing Licence Holder: MA NDLOVU ID NO. 7708145630084	6)	Existing Licence Holder Address: 29 CANBERRA AVENUE REDHILL KWAZULU NATAL 4051
7)	Type of application: DECEASED TRANSFER AND NEW OPERATING LICENCE	8)	Operating Licence Number: LGKZN1403001700
9)	Vehicle Type: MINIBUS TAXI	10)	1 X 9-16 (SEATED) + 0 (STANDING)
11)	Region: GREATER NORTH		
12.1	2206OA2206S900054647 - EMTSHEBHENI TO KWA-MASHU CROSSROADS FROM EMTSHEBENI TAXI, RIGHT ALONG M25, RIGHT MALANDELA ROAD	RIGHT TO	CROSSROADS TAXI RANK.
12.2	2206OA2206S900054662 - EMTSHEBHENI TO KWA-MASHU MENS HOSTEL FROM: EMTSHEBENI TAXI RANK TO KWAMASHU MENS HOSTEL RIGHT TO PROCEED TO THE END POINT AT THE INTERSECTION OF JABULA ROAD A		
12.3	22060A22060A00054664 - FROM EMTSHEBENI TAXI RANK USING ROUTE TO M25 EMTSHEBHENI TAXI RANK AND TO AREAS DESCRIBED ABOVE TO TONGAAT TAXI RANK PROCEED ALONG NTOKOZO ROAD, RIGHT MUSA ROAD, RIGHT MALANDELA ROAD, INTO HANSLET ROAD, RIGHT ABERDARE DRIVE, RIGHT PHOENIX HIGHWAY, PASS MAHATMA GHANDI MEMORIAL HOSPITAL LEFT R102, TURN RIGHT PHOENIX HIGHWAY, LEFT R102, RIGHT INANDA ROAD, LEFT IRELAND STREET, DROP OFF AT VERULAM TAXI RANK, TURN AROUND AT THE RANK AND PROCEED ON IRELAND STREET, RIGHT INANDA, RIGHT R102, LEFT INTO MARKET LANE AND PROCEED TO TONGAAT TAXI RANK AND RETURN BACK ON THE SAME ROUTE TO VERULAM TAXI RANK PROCEED ALONG NTOKOZO ROAD, RIGHT MUSA ROAD, RIGHT MALANDELA ROAD, RIGHT INTO M25 ALONG M25, LEFT INTO R102, TURN RIGHT PHOENIX HIGHWAY, LEFT INTO R102, RIGHT MADA ROAD, RIGHT MALANDELA STREET DROP OFF AT VERULAM TAXI RANK AND RETURN THE SAME ROUTE.		
12.4	2206OA2206MY00181490 - INANDA TO BRIDGE CITY FROM EMTSHEBHENI TAXI RANK ALONG M25 TURN RIGHT TO DALMENY I OFF-LOADAND PICK UP PASSENGERS BACK TO RAILWAY ROAD RIGHT TO		
12.5	22060A22060A00054665 - EMTSHEBENI TO MOLWENI VIA EMEPHINI & GW FROM EMTSHEBHENI TAXI RANK ON M25, STRAIGHT TO P138, LEFT DALM ROUTE. FROM EMTSHEBHENI TAXI RANK M25, STRAIGHT TO P138 TURNII AND RETURN BACK ON THE SAME ROUTE.	IEY MAIN I	ROAD UNTIL EMEPHINI DAM AND RETURN BACK ON THE SAME

		transport Department: Transport Province of KwaZulu-Natal		GAZETTE LGKZNG47-2024-FEB REGION: ALL
1)	Application Nun	nber: APP0170749	2)	Gazette Number: LGKZNG47-2024-FEB
3)	Applicant: ES N ID NO. 54060653 Association: IN/		4)	Applicant Address: 29 CANBERRE AVENUE REDHILL DURBAN 4051
5)	Existing Licence ID NO. 77081456	e Holder: MA NDLOVU 330084	6)	Existing Licence Holder Address: 29 CANBERRA AVENUE REDHILL KWAZULU NATAL 4051
7)	Type of applicat LICENCE	tion: DECEASED TRANSFER AND NEW OPERATING	8)	Operating Licence Number: LGKZN1403001699
9)	Vehicle Type: M	INIBUS TAXI	10)	1 X 9-16 (SEATED) + 0 (STANDING)
11)	Region: GREAT	ER NORTH		
12.1		0054647 - EMTSHEBHENI TO KWA-MASHU CROSSROADS 3ENI TAXI, RIGHT ALONG M25, RIGHT MALANDELA ROAD RI	GHT TO	CROSSROADS TAXI RANK.
12.2	FROM: EMTSHE	0054662 - EMTSHEBHENI TO KWA-MASHU MENS HOSTEL BENI TAXI RANK TO KWAMASHU MENS HOSTEL RIGHT TO N HE END POINT AT THE INTERSECTION OF JABULA ROAD AN		ELA ROAD, LEFT INTO MUSA ROAD, LEFT INTO JABULA ROAD AND OZO ROAD.
12.3	EMTSHEBHENI RIGHT MALANDI LEFT R102, TUR AROUND AT THI RANK AND RETU ROAD, RIGHT IN	ELA ROAD, INTO HANSLET ROAD, RIGHT ABERDARE DRIVE, N RIGHT PHOENIX HIGHWAY, LEFT R102, RIGHT INANDA RC E RANK AND PROCEED ON IRELAND STREET, RIGHT INAND, INN BACK ON THE SAME ROUTE TO VERULAM TAXI RANK F	T TAXI R RIGHT I DAD, LEF A, RIGHT PROCEEI X HIGHV	ANK PROCEED ALONG NTOKOZO ROAD, RIGHT MUSA ROAD, PHOENIX HIGHWAY, PASS MAHATMA GHANDI MEMORIAL HOSPITAL T IRELAND STREET, DROP OFF AT VERULAM TAXI RANK, TURN R102, LEFT INTO MARKET LANE AND PROCEED TO TONGAAT TAXI D ALONG NTOKOZO ROAD, RIGHT MUSA ROAD, RIGHT MALANDELA VAY, LEFT INTO R102, RIGHT INANDA ROAD, LEFT TURN IRELAND
12.4	FROM EMTSHEE	0181490 - INANDA TO BRIDGE CITY BHENI TAXI RANK ALONG M25 TURN RIGHT TO DALMENY RO PICK UP PASSENGERS BACK TO RAILWAY ROAD RIGHT TO	DAD,LEF DLMENY	T TO RAILWAY ROAD,LEFT TO RAILWAY ROAD TO BRIDGE CITY 'ROAD TAKE LEFT TO M25 BACK TO EMTSHEBHENI TAXI RANK.
12.5	FROM EMTSHEE ROUTE. FROM E	0054665 - EMTSHEBENI TO MOLWENI VIA EMEPHINI & GWA 3HENI TAXI RANK ON M25, STRAIGHT TO P138, LEFT DALME MTSHEBHENI TAXI RANK M25, STRAIGHT TO P138 TURNING ACK ON THE SAME ROUTE.	Y MAIN I	USE ROAD UNTIL EMEPHINI DAM AND RETURN BACK ON THE SAME INTERSECTION P138 AND MOLWENI ROAD AT GWALA'S HOUSE

		transport Department: Transport Province of KwaZulu-Natal		GAZETTE LGKZNG47-2024-FEB REGION: ALL
1)	Application Nun	nber: APP0170769	2)	Gazette Number: LGKZNG47-2024-FEB
3)	Applicant: H SIS ID NO. 71061457 Association: NT		4)	Applicant Address: 20503 WATHANGA AREA NTSHONGWENI HAMMARSDALE 3699
5)	Existing Licence ID NO. 63010255	e Holder: TM MAKATINI 559085	6)	Existing Licence Holder Address: 6 CLOCKNER STREET NEW GERMANY 3610
7)	Type of applicat	ion: NORMAL TRANSFER	8)	Operating Licence Number: LGKZN1503001780
9)	Vehicle Type: M	INIBUS	10)	1 X 14 (SEATED) + 0 (STANDING)
11)	Region: DURBA	N WEST		
12.1	FROM NTSHOW, KASSIER ROAD, GARAGE,PASS I INTO R103/ OLD MARGARETS ST INTO SHONGWE EVERTON, GILLI ROAD, RIGHT TI IN REVERSE. ALTERNATIVE R FROM M13 KLOO STREET, RIGHT INTO KINGS RO/ RETURN ALONG	LEFT TURN P454 / J.B. MCINTOSH ROAD SUMMERVE M13,LEFT TURN INTO FRASER ROAD AND BACK.PRO MAIN ROAD,RIGHT TURN INTO AZALIA ROAD TO PET REET RIGHT INTO R103/ OLD MAIN ROAD,LEFT TURN INI ROAD INTO HILLCREST TURN AROUND AZALIA R(IS,PASS MAYTIME STORES KLOOF,LEFT TURN INTO JRN INTO ANDERSON ROAD AND RIGHT INTO ANDEF OUTE OF AREA TURN INTO PIONNEER ROAD,INTO WYEBAN TURN INTO BOHMER ROAD,STRAIGHT INTO HIGH ST DARIGHT TURN INTO M13/ OLD MAIN ROAD, LEFT TU	ED AND RETURI CEED ALONG K/ TROL FILING ST/ N INTO M13FROM DAD LEFT INTO I VILLAGE ROAD, RSON ROAD TAX K ROAD(M39),R REET,RIGHT TU RN INTO ANDER TOWNFROM BU:	, RIGHT ON - RAMP INTO M13,LEFT TURN INTO M31/OLD MAIN KI RANK,PICK AND DROP AND RETURN ALONG THE SAME ROUTE IGHT TURN INTO GLAMIS ROAD (M39),RIGHT TURN INTO BOSSE RN INTO CAMPBELL ROAD,BECOMING GLENUGIE ROAD,RIGHT ISON ROAD AND RIGHT INTO ANDERSON ROAD TAXI RANK AND X FARM TAXI RANK,RIGHT TURN INTO D755,RIGHT TURN INTO
12.2	2202L622065P00			RSDALE DIRECT, ALONG MPUMALANGA/HAMMERSDALE MAIN

	transport Department: Transport Province of P	Ort KwaZulu-Natal		GAZETTE LGKZNG47-2024-FEB REGION: ALL
1)	Application Number: APP017077		2)	Gazette Number: LGKZNG47-2024-FEB
3)	Applicant: BE MSANE ID NO. 8204165610080 Association: MATIMATOLO TAXI	ASSOCIATION	4)	Applicant Address: P O BOX 1247 GREYTOWN 3250
5)	Existing Licence Holder: ME MSA ID NO. 5407125252082	NE	6)	Existing Licence Holder Address: P.O BOX 377 GREVTOWN KWAZULU-NATAL
				3250
7)	Type of application: RENEWAL A	ND NORMAL TRANSFER	8)	Operating Licence Number: LGKZN0203000952
9)	Vehicle Type: MINIBUS		10)	1 X 15 (SEATED) + 0 (STANDING)
11)	Region: UMGUNGUNDLOVU			
12.2	FROM MATIMATOLO VIA D1627, TURN LEFT TO R74, PASS WELGEGUND GARAGE THROUGH GREYTOWN, JOIN R33, PASS NEW HANOVER, PASS PIETERMARITZBURG, JOIN N3 AGAIN TO DURBAN, OFFLOAD PASSENGERS TO BEREA STREET AND LOAD BACK TO MATIMATOLO USING THE SAME ROUTE.			
	2202C72207KA00054927 - ESHANE TO KRANSKOP FROM SHANE VIA D1627 PASS AHRENS TURN RIGHT TO R74, TURN LEFT TO KRANSKOP , TURN LEFT TO THE RANK OFFLOAD AND LOAD PASSENGERS BACK TO MATIMATOLO VIA SAME ROUTE.			
12.3	2202C72100H310054928 - RIETVLEI	TO PIETERMARITZBURG		
	FROM RIET VLEI TAXI RANK VIA R74, PASS HOWICK TO N3 TO PIETERMARITZBURG, BY CHURCH STREET AND TURN LEFT TO PIETERMARITZ STREET AND AGAIN TO CHURCH STREET TO KWAMDAPHUNA RANK WHERE WE OFFLOAD AND LOAD PASSENGERS BACK TO RIETVLEI.			
12.4	2202C72202C700054929 - ENTEMBE	NI TO GREYTOWN		
	FROM NTEMBISWENI VIA D1327 TO R74 PASS WELGEGUND GARAGE TO GREYTOWN TURN LEFT TO MATLAND STREET RIGHT INTO SURGENT STREET TO THE RANK OFF LOAD AND LOAD BACK TO MATIMATOLO VIA SAME ROUTE.			
12.5	2202C72202C700054930 - MBALANE	TO GREYTOWN		
	FROM MBALANE VIA D21 PASS GRE SURGE3NT STREET LOAD BACK T		YTOWN TURN RIG	GHT TO DURBAN STREET RIGHT INTO BELL STREET LEFT INTO
12.6	2202C72202C700054924 - ESHANE	O GREYTOWN		
	FROM SHANE VIA D1627 AND R74, BACK TO SHANE VIA SAME ROUTE	ASS WELGEGUND GARAGE TO	GREYTOWN TUR	IN LEFT TO SURGENT STREET OFFLOAD AND LOAD PASSENGERS
12.7	2202C72100H310054925 - 2. MATIMA	TOLO TO PIETERMARITZBURG		
	FROM MATIMATOLO VIA D1627, TURN LEFT TO R74, PASS WELGEGUND GARAGE, THROUGH GREYTOWN AND JOIN R33, PASS NEW HANOVER TO PIETERMARITZBURG, CHURCH STREET, TURN RIGHT TO PIETERMARITZ STREET TO CHURCH STREET TO RANK (KWAMDAPHUNA), OFFLOAD AND LOAD PASSENGERS BACK TO MATIMATOLO VIA SAME ROUTE (NO PICKING UP IN GREYTOWN).			

	transport Department:		GAZETTE LGKZNG47-2024-FEB	
4	Transport Province of KwaZulu-Natal		REGION: ALL	
1)	Application Number: APP0170802	2)	Gazette Number: LGKZNG47-2024-FEB	
3)	Applicant: NG MABASO ID NO. 6402110639087 Association: QADI-NYUSWA TAXI OWNERS ASSOCIATION	4)	Applicant Address: P O BOX 1100 HILLCREST 3650	
5)	Existing Licence Holder: MT MABASO ID NO. 8607185736083	6)	Existing Licence Holder Address: P O BOX 1160 HILLCREST 3650	
7)	Type of application: NORMAL TRANSFER	8)	Operating Licence Number: LGKZN1503001690	
9)	Vehicle Type: MINIBUS	10)	1 X 15 (SEATED) + 0 (STANDING)	
11)	Region: DURBAN WEST			
12.1	2206RK2206RK00048829 - CHARTER SERVICE			
	FROM QADI-NYUSWA TO POINT WITHIN PROVINCE OF KZN ONLY. NO	PICKING UP C	OR SETTING DOWN OF PASSENGERS EN ROUTE.	
12.2	220BGN2206NE00193667 - 1. KWANYUSWA TO HILLCREST. FROM KWANYUSWA TAXI RANK JOIN MANQOBE DRIVE SET DOWN & HILL) SET DOWN PASSENGERS AND DRIVE ALONG OLD MAQIN ROAE RANK RETURN ON THE SAME ROUTE TO KWANYUSWA.			
12.3	220BGN21004R00193668 - 3. KWANYUSWA TO DURBAN.			
	FROM KWANYUSWA TAXI RANK JOIN MANQOBA DRIVE & TURN LEFT INTO OLD MAIN ROAD (BOTHA'S HILL) & RIGHT ON THE ROBOT TO KASSIER ROAD (ASSAGAY) AND LEFT TO N3 (FREEWAY TO DURBAN SET DOWN PASSENGERS AT OFF RAMP TO BRICKFIELD ROAD BUS STOP & BACK TO N3 TURN LEFT TO TOLLGATE AND SET DOWN PASSENGERS ALONG DINIZULU ROAD (BEREA ROAD) AND BACK TO JOHANNES NKOSI STREET (OLD DUTCH ROAD) TURN RIGHT TO MARKET STREET AND SET DOWN PASSENGERS ALONG THE WAY PASS AND TURN RIGHT NEXT TO CHESTERVILLE RANK ACROSS WARWICK AVENUE TO UNIVERSITY LANE UNTIL WE REACH TAXI RANK NO 570 AND RETURN RETURN TRIP. FROM RANK NO 570 (DURBAN) TURNB TO WARWICK AVENUE (JULIUS NYERERE STREET) AND LEFT INTO N3 FREEWAY - CARRY ON AND TURN RIGHT TO KASSIER ROAD (ASSAGAY) SET DOWN AND PICK UP PASSENGERS AND TURN LEFT OLD MAIN ROAD (BOTHA'S HILL) AND RIGHT TO MANOBA			
12.4	DRIVE TO KWANYUŚWA TAXI RANK. 220BGN220B5900193669 - 4. KWANYUSWA TO CAMPERDOWN.			
	FROM KWANYUSWA TAXI RANK JOIN MANQOBA DRIVE AND TURN RIGHT TO OLD MAIN ROAD (BOTHA'S HILL) SET DOWN AND PICK UP PASSENGERS ON THE WAY AND TURN LEFT NEXT TO THOUSANDS HILLHOTEL AND TURN RIGHT INTO MEADWAY ROAD AND TURN RIGHT TO R103 (CATORIDGE) AND TURN RIGHT AND TURN RIGHT INTO DUNBAR SPAR (CATORIDGE) SET DOWN PASSENGERS AND BACK TO R103 AND TURN RIGHT N3 (FREEWAY) RURN LEFT TO CAMPERDOWN TURN OFF AND RIGHT INTO CAMPERDOWN SHOPPING CENTRE (RANK) RETURN SAME ROUTE TO KWANYUSWA TAXI RANK.			
	RETURN TRIP.			
	FROM CAMPERDOWN SHOPPING CENTRE (RANK) TURN LEFT INTO N DUNBAR SHOPPING CENTRE AND RETURN TO KWANYUSWA TAXI RA	I3 FREEWAY A	ND LEFT INTO R103 CATORIDGE & PICK UP PASSENGERS AT	
12.5	21004R21004R200047933 - NYUSWA TO PINETOWN TO KWARTOONA TAAT NAWL. 21004R21004R20047933 - NYUSWA TO PINETOWN FROM QADI/NYUSWA RANK ALONG UNNAMED ROADS THROUGH SHELELE, MGOGOZI, MABEDLANA, MLAMBO, MKHIZWANE, EZITHOLENI, MATHEBETHU, MNAMATHA, SHAYAMOYA, SIKHELEKEHLENI, INTO OLD MAIN ROAD PASS VALLEY TRUST, QADI EXTENSION, BOTHA'S HILL, BOTHA'S HILL STATION, PASS KEARSNEY COLLEGE, INTO MKHIZE ROAD, ASSAGAY ROAD, ALONG THE M13 TO HILLCREST TAXI RANK IN INANDA ROAD, RETURN TO THE M13, PASS POLICE STATION, HILDENE, WISTON PARK, GILLETS, MAYTIME CENTRE, KLOOF SHOPPING CENTRE, PROCEED ALONG THE M13 THROUGH FIELD'S HILL TO THE INTERSECTION WITH OLD MAIN ROAD AND RICHMOND ROAD.			
	ALTERNATE: TURN LEFT INTO OLD MAIN ROAD IN PINETOWN AND PROCEED TO A THE SAME ROUTE IN THE OPPOSITE DIRECTION.	NDERSON STF	REET TAXI RANK AND RETURN TO THE STARTING POINT ALONG	
	TURN RIGHT INTO RICHMOND ROAD, LEFT INTO TRAFFORD ROAD, H ROAD, CLARK ROAD, MOSS ROAD, ALEXANDER ROAD, BACK IN TO R ANDERSON TAXI RANK AND RETURN TO THE STARTING POINT ALON	ICHMOND ROA	D. INTO OLD MAIN ROAD. LEFT INTO ANDERSON STREET INTO	
12.6	KZNNRCB601NS115897AA - PINETOWN TO KWANYUSWA			
	PINETOWN TO NYUSWA RESERVE VIA ASSEGAY, BOTHAS HILL, GILL MNATHA, SCHOTCHVILLE, MATHEBETHU, MAMNQOBA.	ITS, HILLCRES	T, HILLDENE, KLOOF, MAYTIME, WESTERN PARK, VALLEY TRUST,	
12.7	2.7 KZNNRCBC601NS115866 - PINETOWN TO NYUSWA RESERVE VIA MABEDLANE, NGONGOZI, EZITHOLENI, MKHIZWANA, SDANGENI			

		transport Department: Transport Province of KwaZulu-Natal		GAZETTE LGKZNG47-2024-FEB REGION: ALL
		ADD0470740		
1) 3)	Applicant: BB LI ID NO. 48032951		2) 4)	Gazette Number: LGKZNG47-2024-FEB Applicant Address: 1000 ZAZI ROAD CLERNAVILLE KWAZULU NATAL
5)	Existing Licence ID NO. NOT APF	e Holder: NOT APPLICABLE PLICABLE	6)	3602 Existing Licence Holder Address: NOT APPLICABLE
7)	Type of applicat	ion: NEW OPERATING LICENCE	8)	Operating Licence Number: LGKZN1503001126
9)	Vehicle Type: M		0) 10)	1 X 14 (SEATED) + 0 (STANDING)
11)	Region: DURBA		,	
12.1	21004R2206RK0	0048118 - CLERMONT TO DURBAN		
	ROAD, TURN RIG ALIWAL STREET UNIVERSITY AV	GHT INTO M13 JOIN N3, WESTERN FREE WAY, TURN RIGHT , TURN LEFT INTO PINE STREET, TURN RIGHT INTO RUSSE	INTO GE LL STRE	ROAD, TURN LEFT INTO OTTO VOLEK ROAD JOIN STAPLETON REY STREET, TURN LEFT INTO WEST STREET, TURN LEFT INTO ET, TURN LEFT INTO LEOPOLD STREET, JOIN MARKET STREET, 'URN WITH WARWICK AVENUE, TURN LEFT INTO CANNONGATE
12.2	 21004R2206P900048121 - CONDITIONS GENERAL CONDITIONS APPLICABLE TO ALL ROUTES: 1).PASSENGERS MAY BE PICKED UP AND/OR SET DOWN ONLY AT DESIGNATED TAXI RANKS OR TAXI STOPS, WHICH SHALL EXCLUDE BUS STOI 2) ON THE INBOUND TRIP TO DURBAN, NO PASSENGERS MAY BE PICKED UPEN ROUTE FROM ENTERING THE N3, UNTIL REACHING UNIVERSITY AVENUE TAXI RANK NO.231 3) ON THE TRIP TO MOLWENI WYEBANK, NO PASSENGERS MAY BE SET DOWN UNTIL REACHING M13. 4) ENTRY OR RANKING ON PRIVATE PROPERTY IS NOT PERMITTED WITHOUT THE WRITTEN PERMISSION OF THE LANDLORD, A COPY OF WHIC MUST BE SUPPLIED TO THE BOARD. 5) WITHOUT HAVING ENTERED INTO AN AGREEMENT WITH OTHER OPERATORS ON A COMMON ROUTE, AS CONTEMPLATED BY SECTION 88(2) ACT 2000, THE PICKING UP OR SETTING OF PASSENGERS ON SUCH AGREEMENT MUST BE SUPPLIED TO THE BOARD. 6) AT RANKS, WHETHER ON-STREET OR OFF-STREET, ONLY THE TAXIS THAT CAN BE ACCOMADATED IN THE DEMARCATED AREA MAY OCCUP RANK, EXCESS VEHICLES MUST HOLD ELSEWHERE. 7) RANK PERMITS OR LETTERS OF AUTHORITY MUST BE PRODUCED IN RESPECT OF ALL RANKS IN MUNICIPAL AREAS, IN PARTICULAR MAJOR TOWNS AND CITIES AND IN PARTICULAR INTER-PROVINCIAL DESTINATIONS. 8) THE ALLOCATION OF ANY ROUTE OR PORTION OF ROUTE IS SUBJECT TO THE CONDITION THAT IT HAS BEEN APPROVED AND ALLOCATED I GOOD FAITH AND THAT SUCH ROUTE WILL BE INVALID SHOULD IT TRANSPIRE THAT THE ROUTE OR PORTION THERE OF WILL, OR HAS CAUSE CONFLICT DUE TO IT HAVING BEEN APPROVED BASED ON INCORRECT OR FALSE INFORMATION SUPPLIED TO THE BOARD OR AS RESULT OF / ERROR.IN SUCH INSTANCE THE OPERATING LICENCE MUST BE RETURNED TO THE BOARD FOR CORRECTION. 9) THE VEHICLE MUST BE COVERED BY MOTOR VEHICLE INSURANCE AS WELL AS PERSONAL LIABILITY INSURANCE. 			DUTE FROM ENTERING THE N3, UNTIL REACHING UNIVERSITY TIL REACHING M13. WRITTEN PERMISSION OF THE LANDLORD, A COPY OF WHICH N A COMMON ROUTE, AS CONTEMPLATED BY SECTION 88(2) OF MUST BE SUPPLIED TO THE BOARD. BE ACCOMADATED IN THE DEMARCATED AREA MAY OCCUPY THE OF ALL RANKS IN MUNICIPAL AREAS, IN PARTICULAR MAJOR CONDITION THAT IT HAS BEEN APPROVED AND ALLOCATED IN AT THE ROUTE OR PORTION THERE OF WILL, OR HAS CAUSED INFORMATION SUPPLIED TO THE BOARD OR AS RESULT OF AN E BOARD FOR CORRECTION.
12.3	2206PC2206LS00050241 - KWADABEKA D TO DURBAN FROM KWADABEKA D TAXI RANK, PASSING KWADABEKA CLINIC TURN RIGHT INTO NORTH ROAD, TURN RIGHT INTO 3RD AVENUE, JOIN DINKLE ROAD, JOIN OTTO VOLEK ROAD, JOIN STAPLETON ROAD, TURN LEFT INTO M13, JOIN N3, WESTERN FREE WAY, TURN RIGHT INTO GREY STREET LEFT INTO WEST STREET, TURN LEFT INTO ALIWAL STREET, TURN LEFT INTO PINE STREET, TURN RIGHT INTO STREET, TURN RIGHT INTO CITY MARKET, UNIVERSITY AVENUE, TURN RIGHT INTO RANK NO. 231 WARWICK AVENUE AND RETURN V WARWICK AVENUE, TURN LEFT INTO CANNONGATE ROAD ALONG N3 OFF RAMP AND USING THE SAME ROUTE IN THE OPPOSITE DIRECTION A PROCEED TO KWADABEKA D TAXI RANK.			I N3, WESTERN FREE WAY, TURN RIGHT INTO GREY STREET, TURN E STREET, TURN RIGHT INTO RUSSEL STREET, TURN LEFT INTO RIGHT INTO RANK NO. 231 WARWICK AVENUE AND RETURN WITH
12.4	2206PC2206LS0	0050243 - KK HOSTEL TO DURBAN		
	FROM KK TAXI RANK TURN LEFT INTO NORTH ROAD, TURN RIGHT INTO 12TH STREET JOIN DINKELMAN ROAD JOIN OTTO VOLEK ROAD, JOIN STAPLETON ROAD, TURN RIGHT INTO M13 JOIN N3, TURN RIGHT INTO WESTERN FREEWAY, TURN RIGHT INTO GREY STREET, TURN LEFT INTO W STREET, TURN LEFT INTO AILWAL STREET, TURN LEFT INTO PINE STREET, TURN RIGHT INTO RUSSEL STREET, TURN LEFT INTO LOOPOLD STREE TO CITY MARKET, UNIVERSITY AVENUE, TURN RIGHT INTO RANK NO. 231/ WARWICK AVENUE AND RETURN WITH WARWICK AVENUE TURNING LE INTO CANNONGATE ROAD ALONG N3 OFF RAMP AND USING THE SAME ROUTE PROCEEDING TO KK HOSTEL TAXI RANK.			REEWAY, TURN RIGHT INTO GREY STREET, TURN LEFT INTO WEST RIGHT INTO RUSSEL STREET, TURN LEFT INTO LEOPOLD STREET, IX AVENUE AND RETURN WITH WARWICK AVENUE TURNING LEFT
12.5	2206PC2206RK00050246 - KK HOSTEL TO PINETOWN FROM KK RANK TURN LEFT INTO NORTH ROAD, TURN RIGHT INTO 12TH STREET, JOIN DINKELMAN ROAD, TURN RIGHT INTO SHEPSTONE ROAD, TURN RIGHT INTO CROMPTON STREET, TURN RIGHT INTO UNION LANE, TURN LEFT INTO GLENUGIE ROAD, JOIN MOODIE STREET, TURN LEFT INTO HILL STREET INTO HILL STREET TAXI RANK AND RETURN WITH HILL STREET, TURN LEFT INTO MOODIE STREET, JOIN GLENUGIE ROAD, TURN RIGHT INTO LAUTH STREET, TURN LEFT INTO CROMPTON STREET, TURN LEFT INTO SHEPSTONE ROAD, TURN RIGHT INTO DINKELMAN ROAD, TURN RIGH INTO 1ST AVENUE, TURN LEFT INTO NORTH ROAD, TURN RIGHT INTO AND INTO KK TAXI RANK.			T INTO GLENUGIE ROAD, JOIN MOODIE STREET, TURN LEFT INTO N LEFT INTO MOODIE STREET, JOIN GLENUGIE ROAD, TURN RIGHT PSTONE ROAD, TURN RIGHT INTO DINKELMAN ROAD, TURN RIGHT
12.6	FROM KWADABI JOINING OTTO TURN LEFT INTO INTO LEOPOLD	/OLEK ROAD, JOIN STAPLETON ROAD, JOIN M13, JOIN N3 T) WEST STREET, TURN LEFT INTO ALIWAL STREET, TURN L STREET, TO CITY MARKET, UNIVERSITY AVENUE TURN RIG LEFT INTO CANNONGATE ROAD ALONG N3 OFF RAMP AND	URN RIG EFT INT HT INTC	OAD, TURN RIGHT INTO 3RD AVENUE JOIN DINKELMAN ROAD, HT INTO WESTERN FREEWAY, TURN RIGHT INTO GREY STREET O PINE STREET, TURN RIGHT INTO RUSSEL STREET, TURN LEFT) RANK NO. 231 WARWICK AVENUE AND RETURN WITH WARWICK 'HE SAME ROUTE IN THE OPPOSITE DIRECTION AND PROCEED TO
12.7	21004R2206RK0	0048119 - CLERMONT TO PINETOWN		
				ROAD JOIN SHEPSTONE ROAD, TURN RIGHT INTO CROMPTON MOODIE STREET, TURN RIGHT INTO HILL STREET INTO HILL STREET
	FROM HILL STR			N RIGHT INTO LAUTH STREET, TURN LEFT INTO CROMPTON IT ROAD TURN RIGHT INTO NORTH ROAD TO CLERMONT TAXI

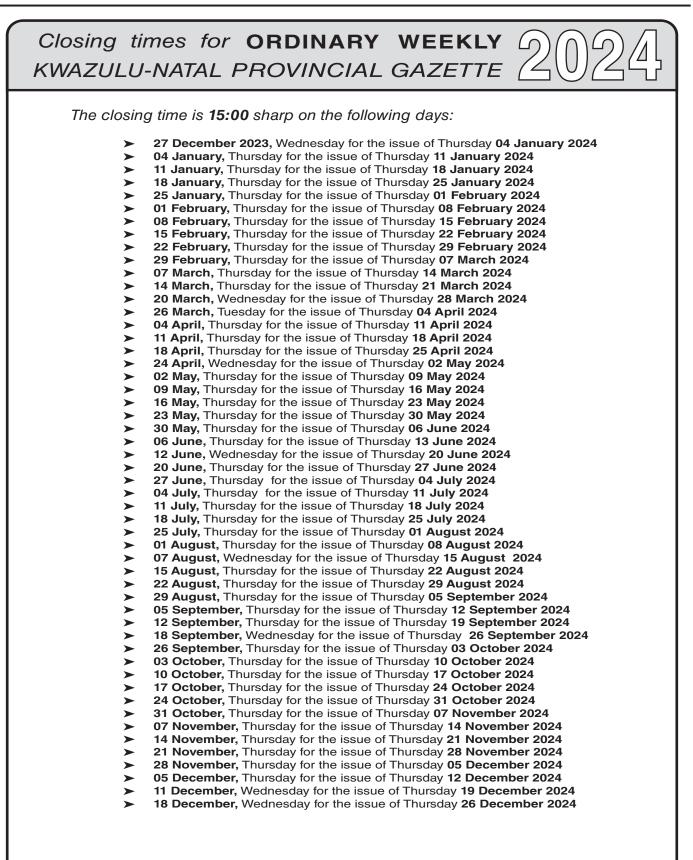
		transport Department: Transport Province of KwaZulu-Natal	GAZETTE LGKZNG47-2024-FEB REGION: ALL
12.8	21004R2206P900	0048120 - CLERMONT TO WESTMEAD	
	TURN RIGHT INT TRAFFORD ROA	TO LAUGHT STREET, TURN LEFT INTO GLENUGIE	POSSELT ROAD JOIN SHEPSTONE ROAD, TURN RIGHT INTO CROMPTON STREET, ROAD, TURN LEFT INTO OLD MAIN ROAD, JOIN RICHMOND ROAD, TURN RIGHT INTO IOGANY ROAD A TO A DESIGNATED TAXI STOP AND RETURN ALONG THE SAME
	STREET, TURN F	RIGHT INTO LAUTH STREET, TURN LEFT INTO GLE	D JOIN POSSELT ROAD JOIN SHEPSTONE ROAD, TURN RIGHT INTO CROMPTON NUGIE ROAD, TURN RIGHT INTO OLD MAIN ROAD JOIN RICHMOND ROAD, TURN TO A DESIGNATED TAXI STOP AND RETURN TO CLERMONT TAXI RANK ALONG THE
	TURN RIGHT INT ALEXANDER RO	TO LAUTH STREET, TURN LEFT INTO GLENUGIE R	D JOIN POSSELT ROAD SHEPSTONE ROAD, TURN RIGHT INTO CROMPTON STREET, JAD TURN RIGHT INTO OLD MAIN ROAD JOIN RICHMOND ROAD, TURN RIGHT INTO INTO CIRCUIT ROAD, TURN RIGHT INTO CLARK ROAD, TURN LEFT INTO ALEXANDER AME ROUTE TO CLERMONT TAXI RANK.
12.9	2206PC2206RK0	0050236 - KWADABEKA A TO PINETOWN	
	TURN RIGHT INT JOINING MOODI STREET JOIN GI	TO SHEPSTONE ROAD, TURN RIGHT INTO CROMP E STREET, TURN LEFT INTO HILL STREET, INTO H	T INTO NORTH ROAD, TURN LEFT INTO 3RD AVENUE JOINING DINKELMAN ROAD, TON STREET, TURN RIGHT INTO UNION LANE, TURN LEFT INTO GLENUGIE ROAD ILL STREET TAXI RANK AND RETURN WITH HILL STREET, TURN LEFT INTO MOODIE , TURN LEFT INTO CROMPTON STREET, TURN LEFT INTO SHEPSTONE ROAD TURN ND PROCEED TO KWA-DABEKA A TAXI RANK.
12.10	2206PC2206RK0	0050238 - KWADABEKA D TO PINETOWN	
	ROAD, TURN RIG ROAD JOIN MOO STREET JOIN GI	GHT INTO SHEPSTONE ROAD, TURN RIGHT INTO (DDIE STREET, TURN RIGHT INTO HILL STREET, INT LENUGIE ROAD, TURN RIGHT INTO LAUTH STREET	C TURN RIGHT INTO NORTH ROAD, TURN RIGHT INTO 3RD AVENUE JOIN DINKELMAN ROMPTON STREET, TURN RIGHT INTO UNION LANE, TURN LEFT INTO GLENUGIE O HILL TAXI RANK AND RETURN WITH HILL STREET, TURN LEFT INTO MOODIE T, TURN LEFT INTO CROMPTON STREET, TURN LEFT INTO SHEPSTONE ROAD, TURN FT INTO NORTH ROAD AND PROCEED TO KWA DABEKA "D" TAXI RANK.
12.11	2206PC2206RK0	0050247 - KK HOSTEL TO WESTMEAD	
	TURN LEFT INTO RICHMOND ROA	CROMPTON STREET, TURN RIGHT INTO LAUTH	T INTO 12TH STREET, JOIN DINKELMAN ROAD, TURN RIGHT INTO SHEPSTONE ROAD, STREET, TURN LEFT INTO GLENUGIE ROAD, TURN RIGHT INTO OLD MAIN ROAD, OODWOOD ROAD, TURN LEFT INTO MAHOGANY ROAD TO A DESIGNATED TAXI STOP
	ROAD, TURN RIG		ROMPTON STREET, TURN RIGHT INTO LAUGHT STREET, TURN LEFT INTO ROAD, TURN RIGHT INTO TRAFFORD STREET JOIN HILLCLIMB ROAD, TO MONZA
	ROAD, TURN RIG ROAD, TURN RIG INTO CIRCUIT R	GHT INTO OLD MAIN ROAD, RICHMOND ROAD, TUI	TINTO 3RD AVENUE JOIN DINKELMAN ROMPTON STREET, TURN RIGHT INTO LAUGHT ROAD, TURN LEFT INTO GLENUGIE RN RIGHT INTO ALEXANDER ROAD, TURN LEFT INTO MALCOM ROAD, TURN RIGHT UNTO ALEXANDER ROAD TO A DESIGNATED TAXI STOP, AND RETURN ALONG THE

1		transport		GAZETTE
2		Department:		LGKZNG47-2024-FEB
4	ALL	Transport Province of KwaZulu-Natal		REGION: ALL
1)	Application Nur	nber: APP0170728	2)	Gazette Number: LGKZNG47-2024-FEB
3)	Applicant: SI HL		2) 4)	Applicant Address:
3,	ID NO. 61101407	705089	-,	37 ST MARY'S ROAD
	Association: ST	WENDOLINS KLAARWATER TAXI OWNERS ASS.		KLOOF 3610
5)	Existing Licence ID NO. NOT APP	e Holder: NOT APPLICABLE 'LICABLE	6)	Existing Licence Holder Address: NOT APPLICABLE
7)	Type of applicat	tion: NEW OPERATING LICENCE	8)	Operating Licence Number: NOTAVAILABLE
9)	Vehicle Type: M	INIBUS	10)	1 X 15 (SEATED) + 0 (STANDING)
11)	Region: DURBA	N WEST		
12.1	2206R621004R0	0048150 - ST WENDOLINS TO DURBAN		
				ND ROAD) TURN RIGHT INTO N3 TURN LEFT INTO OLD DUCHT LISH MARKET, RIGHT INTO WARWICK AVENUE RANK NO.107 AND
	TURN LEFT INTO STREET, TURN	D OLD DUTCH ROAD, JOINING ALICE STREET TURN RIG	HT INTO SOL	R, TURN LEFT INTO M1 (RICHMOND ROAD) TURN RIGHT INTO N3 DIERS WAY, RIGHT INTO PINE STREET, TURN RIGHT INTO RUSSEL ROAD TO ENGLISH MARKET, RIGHT INTO WARWICK AVENUE
	2.3 FROM ST WENDOLINS TAXI RANK ALONG KLAARWATER ROAD, DERMAT ROAD TO LUGANDA, TURN LEFT INTO INTAKE ROAD, TURN LEFT M1 TU RIGHT INTO N3, TURN LEFT INTO OLD DUTCH ROAD, RIGHT MARKET ROAD, RIGHT SERVICE ROAD BEHIND ENGLISH MARKET, TURN LEFT INTO WARWICK PLACE PROCEED TO TAXI RANK NO.107 AND BACK TO LUGANDA AND ST WENDOLINS TAXI RANK.			SERVICE ROAD BEHIND ENGLISH MARKET, TURN LEFT INTO
	SAVANNA DRIVE	E, TURN RIGHT INTO M1, TURN LEFT INTO HANS DETTM TO STAPLETON ROAD, TURN RIGHT M13, TURN LEFT IN BEHIND ENGLISH MARKET, RIGHT INTO WARWICK AVEI	AN HIGHWAY TO N3, TURN	TO LUGANDA TURN RIGHT INTO THORNTREE AVENUE JOINING Y (M34) INTO LIMPUS ROAD, LEFT INTO (M5) UNDERWOOD ROAD, I LEFT INTO OLD DUTCH ROAD, RIGHT MARKET ROAD, RIGHT INK NO.107 AND BACK TO WELBEDATCH WEST AND ST
12.2	2206R621004R0	0048151 - ST WENDOLINS - DURBAN VIA JACOBS		
	FROM ST WENDOLINS TAXI RANK TO WELBEDATCH WEST INTO DERMAR ROAD TURN RIGHT INTO THORNTREE AVENUE JOINING SAVANNA DRIVE, TURN RIGHT INTO M1 (HIGGINSON HIGHWAY), TURN LEFT INTO SOUTH COAST ROAD (R102) TURN LEFT INTO BARRIER LANE, TURN LEFT INTO QUALITY STREET, TURN RIGHT INTO M4 PROCEED TO DURBAN, TURN LEFT INTO SMITH STREET, TURN RIGHT INTO WARWICK AVENUE TAXI RANK NO.107 WARWICK AVENUE AND RETURN TO ST WENDOLINS TAXI RANK.			
12.3	2206R62206RK00051171 - ST WENDOLINS TO PINETOWN			
	HOSPITAL ROAD LEFT INTO M1 (F RIGHT INTO ALE	D, LEFT INTO MARIANHILL HOSPITAL TAXI RANK AND BA RICHMOND ROAD) TURN LEFT INTO WESTMEAD ROAD,	CK INTO HO TURN RIGHT) BECOMING	ROAD) TURN LEFT INTO ABBOT FRANCIS ROAD, TURN RIGHT INTO SPITAL ROAD, TURN LEFT INTO ABBOT FRANCIS ROAD, TURN INTO CIRCUIT ROAD, TURN RIGHT INTO CLARK ROAD, TURN OLD MAIN ROAD, TURN RIGHT INTO ANDERSON ROAD STRAIGHT
	ROAD), TURN LE HOSPITAL ROAD	EFT INTO ABBOT FRANCIS ROAD, TURN RIGHT INTO HO:), TURN LEFT INTO ABBOT FRANCIS ROAD, TURN LEFT OAD, TURN RIGHT INTO CLARK ROAD, TURN RIGHT INT RN RIGHT INTO ANDERSON ROAD STRAIGHT INTO ANDI	SPITAL ROAD INTO M1 (RIC O ALEXANDE	URN RIGHT INTO INTAKE ROAD, TURN LEFT INTO M1 (RICHMOND D, LEFT INTO MARIANHILL HOSPITAL TAXI RANK AND BACK INTO CHMOND ROAD) TURN LEFT INTO WESTMEAD ROAD, TURN RIGHT R ROAD, TURN LEFT INTO M1 (RICHMOND ROAD) BECOMING OLD RANK AND BACK TO KLAARWATER TAXI RANK AND ST
	INTO M1 (RICHM RANK AND BACI WESTMEAD RO. (RICHMOND RO.	IOND ROAD), TURN LEFT INTO ABBOT FRANCIS ROAD, T K INTO HOSPITAL ROAD, TURN LEFT INTO ABBOT FRAN AD, TURN RIGHT INTO CIRCUIT ROAD, TURN RIGHT INTO	TURN RIGHT CIS ROAD, TI O CLARK ROA DERSON ROA	ROAD TO LUGANDA, TURN LEFT INTO INTAKE ROAD, TURN LEFT INTO HOSPITAL ROAD, LEFT INTO MARIANHILL HOSPITAL TAXI URN LEFT INTO M1 (RICHMOND ROAD) TURN LEFT INTO AD, TURN RIGHT INTO ALEXANDER ROAD, TURN LEFT INTO M1 AD STRAIGHT INTO ANDERSON TAXI RANK AND BACK INTO
	FROM ST WENDOLINS TAXI RANK TO WELDEDATCH WEST INTO DERMAT ROAD TURN RIGHT TO THORNTREE AVENUE JOINING SAVANNA DRIVE, TURN LEFT INTO M1 (RICHMOND ROAD) TURN LEFT INTO ABBOT FRANCIS ROAD, TURN RIGHT INTO HOSPITAL ROAD, LEFT INTO MARIANHILL HOSPITAL TAXI RANK AND BACK INTO HOSPITAL ROAD, TURN LEFT INTO ABBOT FRANCIS ROAD, TURN LEFT INTO M1 (RICHMOND ROAD) TURN LEFT INTO WESTMEAD ROAD, TURN RIGHT INTO CIRCUIT ROAD, TURN RIGHT INTO CLARK ROAD, TURN RIGHT INTO ALEXANDER ROAD, TURN LEFT INTO M1 (RICHMOND ROAD) BECOMING OLD MAIN ROAD.			
12.4	2206R62209WC0	00048152 - ST WENDOLINS TO ISIPINGO		
	TURN RIGHT IN		COAST ROA	RN RIGHT INTO THORNTREE AVENUE JOINING SAVANNA DRIVE, D (R102) TURN LEFT INTO PRINCE MCWAYIZENI DRIVE, LEFT INTO WELBEDATCH WEST AND ST WENDOLINS TAXI RANK.

		transport Department: Transport		GAZETTE LGKZNG47-2024-FEB REGION: ALL
	ALLE SLUE	Province of KwaZulu-Natal		REGION: ALL
1)	••	nber: APP0170732	2)	Gazette Number: LGKZNG47-2024-FEB
3)	Applicant: SI HL ID NO. 6110140 Association: ST		4)	Applicant Address: 37 ST MARY'S ROAD KLOOF 3610
5)	Existing Licenc ID NO. NOT APP	e Holder: NOT APPLICABLE PLICABLE	6)	Existing Licence Holder Address: NOT APPLICABLE
7)	Type of applicat	tion: NEW OPERATING LICENCE	8)	Operating Licence Number: NOTAVAILABLE
9)	Vehicle Type: M	IINIBUS	10)	1 X 14 (SEATED) + 0 (STANDING)
11)	Region: DURBA	N WEST		
12.1	2206R621004R0	0048150 - ST WENDOLINS TO DURBAN		
				DND ROAD) TURN RIGHT INTO N3 TURN LEFT INTO OLD DUCHT ILISH MARKET, RIGHT INTO WARWICK AVENUE RANK NO.107 AND
	TURN LEFT INTO STREET, TURN	O OLD DUTCH ROAD, JOINING ALICE STREET TURN RIGHT I	NTO SOI SERVICE	R, TURN LEFT INTO M1 (RICHMOND ROAD) TURN RIGHT INTO N3 LDIERS WAY, RIGHT INTO PINE STREET, TURN RIGHT INTO RUSSEL E ROAD TO ENGLISH MARKET, RIGHT INTO WARWICK AVENUE
	RIGHT INTO N3,		, RIGHT	TO LUGANDA, TURN LEFT INTO INTAKE ROAD, TURN LEFT M1 TURN SERVICE ROAD BEHIND ENGLISH MARKET, TURN LEFT INTO I WENDOLINS TAXI RANK.
	SAVANNA DRIVI TURN RIGHT IN	E, TURN RIGHT INTO M1, TURN LEFT INTO HANS DETTMAN I TO STAPLETON ROAD, TURN RIGHT M13, TURN LEFT INTO N BEHIND ENGLISH MARKET, RIGHT INTO WARWICK AVENUE	HIGHWA N3, TURN	TO LUGANDA TURN RIGHT INTO THORNTREE AVENUE JOINING Y (M34) INTO LIMPUS ROAD, LEFT INTO (M5) UNDERWOOD ROAD, I LEFT INTO OLD DUTCH ROAD, RIGHT MARKET ROAD, RIGHT ANK NO.107 AND BACK TO WELBEDATCH WEST AND ST
12.2	2206R621004R0	0048151 - ST WENDOLINS - DURBAN VIA JACOBS		
	TURN RIGHT IN QUALITY STREE	TO M1 (HIGGINSON HIGHWAY), TURN LEFT INTO SOUTH CO.	AST RO	RN RIGHT INTO THORNTREE AVENUE JOINING SAVANNA DRIVE, AD (R102) TURN LEFT INTO BARRIER LANE, TURN LEFT INTO MITH STREET, TURN RIGHT INTO WARWICK AVENUE TAXI RANK
12.3	2206R62206RK0	0051171 - ST WENDOLINS TO PINETOWN		
	HOSPITAL ROAI LEFT INTO M1 (I RIGHT INTO ALE	D, LEFT INTO MARIANHILL HOSPITAL TAXI RANK AND BÀCK RICHMOND ROAD) TURN LEFT INTO WESTMEAD ROAD, TUR	INTO HO	ROAD) TURN LEFT INTO ABBOT FRANCIS ROAD, TURN RIGHT INTO SPITAL ROAD, TURN LEFT INTO ABBOT FRANCIS ROAD, TURN I NITO CIRCUIT ROAD, TURN RIGHT INTO CLARK ROAD, TURN G OLD MAIN ROAD, TURN RIGHT INTO ANDERSON ROAD STRAIGHT
	ROAD), TURN LI HOSPITAL ROAI INTO CIRCUIT R	EFT INTO ABBOT FRANCIS ROAD, TURN RIGHT INTO HOSPIT D, TURN LEFT INTO ABBOT FRANCIS ROAD, TURN LEFT INTO (OAD, TURN RIGHT INTO CLARK ROAD, TURN RIGHT INTO ANDERS NR RIGHT INTO ANDERSON ROAD STRAIGHT INTO ANDERS	TAL RÓA O M1 (RI LEXAND	URN RIGHT INTO INTAKE ROAD, TURN LEFT INTO M1 (RICHMOND D, LEFT INTO MARIANHILL HOSPITAL TAXI RANK AND BACK INTO CHMOND ROAD) TURN LEFT INTO WESTMEAD ROAD, TURN RIGHT ER ROAD, TURN LEFT INTO M1 (RICHMOND ROAD) BECOMING OLD I RANK AND BACK TO KLAARWATER TAXI RANK AND ST
	INTO M1 (RICHM RANK AND BAC WESTMEAD RO (RICHMOND RO	IOND ROAD), TURN LEFT INTO ABBOT FRANCIS ROAD, TUR K INTO HOSPITAL ROAD, TURN LEFT INTO ABBOT FRANCIS AD, TURN RIGHT INTO CIRCUIT ROAD, TURN RIGHT INTO CL	N RIGHT ROAD, T _ARK RC SON RO	ROAD TO LUGANDA, TURN LEFT INTO INTAKE ROAD, TURN LEFT INTO HOSPITAL ROAD, LEFT INTO MARIANHILL HOSPITAL TAXI 'URN LEFT INTO M1 (RICHMOND ROAD) TURN LEFT INTO 'AD, TURR NIGHT INTO ALEXANDER ROAD, TURN LEFT INTO M1 AD STRAIGHT INTO ANDERSON TAXI RANK AND BACK INTO
	TURN LEFT INTO HOSPITAL TAXI INTO WESTMEA	O M1 (RICHMOND ROAD) TURN LEFT INTO ABBOT FRANCIS RANK AND BACK INTO HOSPITAL ROAD, TURN LEFT INTO A	ROAD, T BBOT FI	RN RIGHT TO THORNTREE AVENUE JOINING SAVANNA DRIVE, 'URN RIGHT INTO HOSPITAL ROAD, LEFT INTO MARIANHILL RANCIS ROAD, TURN LEFT INTO M1 (RICHMOND ROAD) TURN LEFT RK ROAD, TURN RIGHT INTO ALEXANDER ROAD, TURN LEFT INTO
12.4	2206R62209WC0	00048152 - ST WENDOLINS TO ISIPINGO		
	TURN RIGHT IN		AST RO	RN RIGHT INTO THORNTREE AVENUE JOINING SAVANNA DRIVE, AD (R102) TURN LEFT INTO PRINCE MCWAYIZENI DRIVE, LEFT INTO 9 WELBEDATCH WEST AND ST WENDOLINS TAXI RANK.

		transport Department: Transport Province of KwaZulu-Natal		GAZETTE LGKZNG47-2024-FEB REGION: ALL
1)	Application Nun	nber: APP0170736	2)	Gazette Number: LGKZNG47-2024-FEB
3)	Applicant: ES N ID NO. 54060653 Association: IN/		4)	Applicant Address: 29 CANBERRA AVENUE REDHILL DURBAN 4051
5)	Existing Licence ID NO. 77081456	e Holder: MA NDLOVU 330084	6)	Existing Licence Holder Address: 29 CANBERRA AVENUE REDHILL KWAZULU NATAL 4051
7)	Type of applicat LICENCE	ion: DECEASED TRANSFER AND NEW OPERATING	8)	Operating Licence Number: LGKZN1403001698
9)	Vehicle Type: M	INIBUS TAXI	10)	1 X 9-16 (SEATED) + 0 (STANDING)
11)	Region: GREAT	ERNORTH		
12.1		0054647 - EMTSHEBHENI TO KWA-MASHU CROSSROADS 3ENI TAXI, RIGHT ALONG M25, RIGHT MALANDELA ROAD RI	GHT TO	CROSSROADS TAXI RANK.
12.2	22060A2206S900054662 - EMTSHEBHENI TO KWA-MASHU MENS HOSTEL FROM: EMTSHEBENI TAXI RANK TO KWAMASHU MENS HOSTEL RIGHT TO MALANDELA ROAD, LEFT INTO MUSA ROAD, LEFT INTO JABULA ROAD AND PROCEED TO THE END POINT AT THE INTERSECTION OF JABULA ROAD AND NTOKOZO ROAD.			
12.3	EMTSHEBHENI RIGHT MALANDI LEFT R102, TUR AROUND AT THE RANK AND RETU ROAD, RIGHT IN	ELA ROAD, INTO HANSLET ROAD, RIGHT ABERDARE DRIVE, N RIGHT PHOENIX HIGHWAY, LEFT R102, RIGHT INANDA RC E RANK AND PROCEED ON IRELAND STREET, RIGHT INAND/ INN BACK ON THE SAME ROUTE TO VERULAM TAXI RANK F	T TAXI R RIGHT I DAD, LEF A, RIGHT PROCEEI X HIGHV	ANK PROCEED ALONG NTOKOZO ROAD, RIGHT MUSA ROAD, PHOENIX HIGHWAY, PASS MAHATMA GHANDI MEMORIAL HOSPITAL T IRELAND STREET, DROP OFF AT VERULAM TAXI RANK, TURN R102, LEFT INTO MARKET LANE AND PROCEED TO TONGAAT TAXI D ALONG NTOKOZO ROAD, RIGHT MUSA ROAD, RIGHT MALANDELA YAY, LEFT INTO R102, RIGHT INANDA ROAD, LEFT TURN IRELAND
12.4	FROM EMTSHEE			T TO RAILWAY ROAD,LEFT TO RAILWAY ROAD TO BRIDGE CITY 'ROAD TAKE LEFT TO M25 BACK TO EMTSHEBHENI TAXI RANK.
12.5	FROM EMTSHEE ROUTE. FROM E		Y MAIN I	USE ROAD UNTIL EMEPHINI DAM AND RETURN BACK ON THE SAME INTERSECTION P138 AND MOLWENI ROAD AT GWALA'S HOUSE

This gazette is also available free online at www.gpwonline.co.za



Printed by and obtainable from the Government Printer, Bosman Street, Private Bag X85, Pretoria, 0001. Contact Centre Tel: 012-748 6200. eMail: info.egazette@gpw.gov.za Publications: Tel: (012) 748 6053, 748 6061, 748 6065