

THE PROVINCE OF MPUMALANGA DIE PROVINSIE MPUMALANGA

Provincial Gazette Extraordinary Buitengewone Provinsiale Koerant


(Registered as a newspaper) • (As 'n nuusblad geregistreer)

Vol. 20

NELSPRUIT, 19 DECEMBER 2013

No. 2242

We all have the power to prevent AIDS



Prevention is the cure

AIDS HEUUNE

0800 012 322

DEPARTMENT OF HEALTH

N.B. The Government Printing Works will not be held responsible for the quality of "Hard Copies" or "Electronic Files" submitted for publication purposes



306293—**A**

IMPORTANT NOTICE

The Government Printing Works will not be held responsible for faxed documents not received due to errors on the fax machine or faxes received which are unclear or incomplete. Please be advised that an "OK" slip, received from a fax machine, will not be accepted as proof that documents were received by the GPW for printing. If documents are faxed to the GPW it will be the sender's responsibility to phone and confirm that the documents were received in good order.

Furthermore the Government Printing Works will also not be held responsible for cancellations and amendments which have not been done on original documents received from clients.

GENERAL NOTICE

NOTICE 447 OF 2013

MPUMALANGA TOURISM AND PARKS AGENCY

PROCLAMATION IN TERMS OF THE MPUMALANGA NATURE CONSERVATION ACT, 1998 (ACT NO. 10 of 1998)

Take note that by the power vested in me by section 85 (a) of the Mpumalanga Nature Conservation Act, 1998, Act 10 of 1998, I intend to amend the definition of the geographical areas comprising the Provincial Nature Reserves, referred to in the schedules hereto. The Provincial Nature Reserves, their amended descriptions and names appear from Schedules 1 to 5 to this notice.

Members of the public are hereby invited to submit written representation on or objections to the notice of the intended amended descriptions of the provincial nature reserves, within 60 days of its publication. Submissions must be lodged with the Chief Executive Officer: Mpumalanga Tourism and Parks Agency, Private Bag X 11338, Nelspruit, 1200.

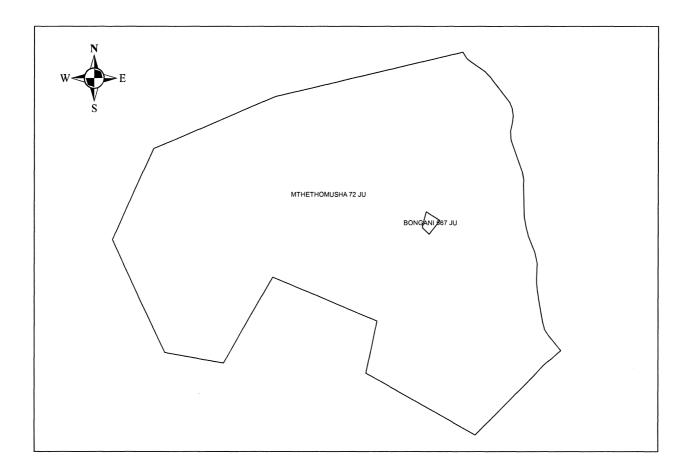
For further information contact Brian Morris on 013 – 759 5388 (tel) or enviroteq@gmail.com

SCHEDULE 1:

DESCRIPTION OF PROVINCIAL NATURE RESERVES, MPUMALANGA PROVINCE MTHETHOMUSHA NATURE RESERVE

The Mthethomusha Nature Reserve situated in the Mpumalanga province; measuring 7501.4848 hectares in extent and defined as follows:

- 1) The farm Mthethomusha No. 71, Situated in the Mbombela Local Municipality, Division of JU, Mpumalanga Province; In extent: 7485.4758 hectares; Held by Deed of Transfer T149745/1999.
- 2) The farm Bongani No. 567, Situated in the Mbombela Local Municipality, Division of JU, Mpumalanga Province; In extent: 16.0090 hectares; Held by Deed of Transfer T140685/1999.



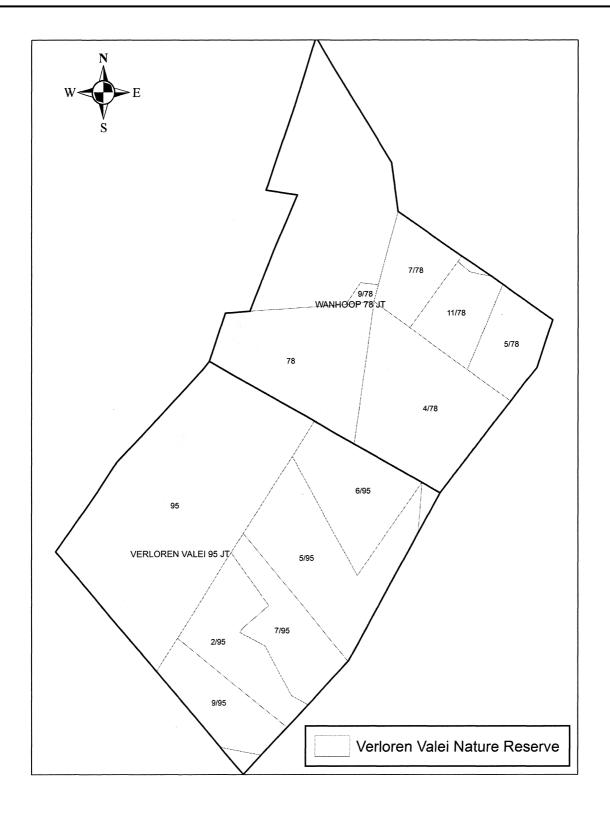
SCHEDULE 2:

DESCRIPTION OF PROVINCIAL NATURE RESERVES – MPUMALANGA PROVINCE

VERLOREN VALEI NATURE RESERVE

The Verloren Valei Nature Reserve situated in the Mpumalanga Province, measuring in extent 6 022.2256 hectares and defined as follows:

- 1) Portion 4 of the farm Wanhoop No. 78, Situated in the Thaba Chweu Local Municipality, Division of JT, Mpumalanga Province; In extent: 744.2521 hectares; Held by Deed of Transfer T25144/1984.
- 2) Portion 5 of the farm Wanhoop No. 78, Situated in the Thaba Chweu Local Municipality, Division of JT, Mpumalanga Province; In extent: 254.9013 hectares; Held by Deed of Transfer T1525/1985.
- 3) Portion 7 of the farm Wanhoop No. 78, Situated in the Thaba Chweu Local Municipality, Division of JT, Mpumalanga Province; In extent: 246.8971 hectares; Held by Deed of Transfer T17157/84.
- 4) Portion 9 of the farm Wanhoop No. 78, Situated in the Thaba Chweu Local Municipality, Division of JT, Mpumalanga Province; In extent: 20.2433 hectares; Held by Deed of Transfer T32965/1984.
- 5) Portion 11 of the farm Wanhoop No. 78, Situated in the Thaba Chweu Local Municipality, Division of JT, Mpumalanga Province; In extent: 235.6797 hectares; Held by Deed of Transfer T5726/1986.
- 6) The Remainder of the farm Wanhoop No. 78, Situated in the Thaba Chweu Local Municipality, Division of JT, Mpumalanga Province; In extent: 671.5769 hectares; Held by Deed of Transfer T32965/1984.
- 7) The Remainder of the farm Verloren Valei No. 95, Situated in the Thaba Chweu Local Municipality, Division of JT, Mpumalanga Province; In extent: 1731.3153 hectares; Held by Deed of Transfer T50848/84 and T57573/1984.
- 8) Portion 2 of the farm Verloren Valei No. 95, Situated in the Thaba Chweu Local Municipality, Division of JT, Mpumalanga Province; In extent: 389.7084 hectares; Held by Deed of Transfer T57573/1984.
- 9) Portion 5 of the farm Verloren Valei No. 95, Situated in the Thaba Chweu Local Municipality, Division of JT, Mpumalanga Province; In extent: 656.8644 hectares; Held by Deed of Transfer T51677/1984.
- 10) Portion 6 of the farm Verloren Valei No. 95, Situated in the Thaba Chweu Local Municipality, Division of JT, Mpumalanga Province; In extent: 428.2660 hectares; Held by Deed of Transfer T20653/84.
- 11)Portion 7 of the farm Verloren Valei No. 95, Situated in the Thaba Chweu Local Municipality, Division of JT, Mpumalanga Province; In extent: 342.6128 hectares; Held by Deed of Transfer T14411/1987.
- 12) Portion 9 of the farm Verloren Valei No. 95, Situated in the Thaba Chweu Local Municipality, Division of JT, Mpumalanga Province; In extent: 299.9083 hectares; Held by Deed of Transfer T37104/1985.



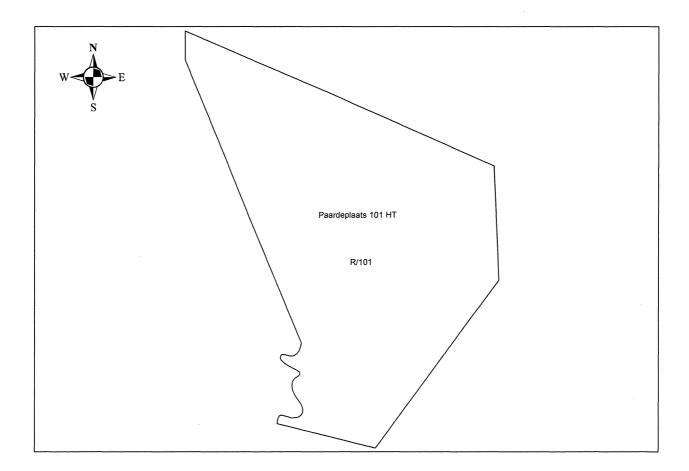
SCHEDULE 3:

DESCRIPTION OF PROVINCIAL NATURE RESERVES – MPUMALANGA PROVINCE

PAARDEPLAATS NATURE RESERVE

The Paardeplaats Nature Reserve situated in the Mpumalanga Province, measuring in extent 2 441.0419 hectares and defined as follows:

1) The farm Paardeplaats No. 101, Situated in the Pixley ka Seme Local Municipality, Division of HT, Mpumalanga Province; In extent: 2441.0419 hectares; Held by Deed of Transfer T 6226/1998.

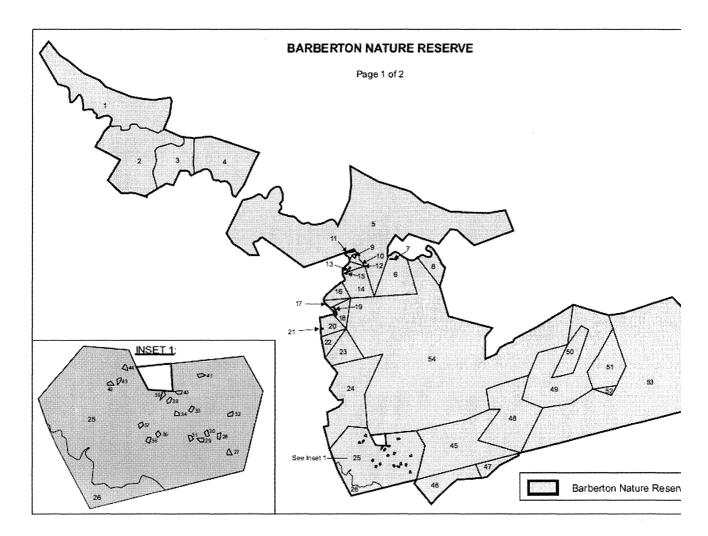


SCHEDULE 4:

DESCRIPTION OF PROVINCIAL NATURE RESERVES – MPUMALANGA PROVINCE

BARBERTON NATURE RESERVE

The Barberton Nature Reserve situated in the Mpumalanga province, measuring in extent 27 808.4725 hectares and defined as follows:



BARBERTON NATURE RESERVE

Page 2 of 2

Rof	Description	Ptn	Size (Ha)
1	HILLSIDE 459 JT	na	1 330.0790
2	BARBERTON NATURE RESERVE 1015 IT	na	1 620.3380
3	BARBERTON NATURE RESERVE 1016 JT	na	445.8430
4	BARBERTON NATURE RESERVE 955 JU	na	783.9820
5	BARBERTON NATURE RESERVE 954 JU	na	4 297.2370
6	SAFFRAAN 562 JU	R/562	407.6480
7	SAFFRAAN 562 JU	1/562	2.0800
8	KAMEELSPOOR 563JU	R/563	157.9930
9	DUBLIN 302 JU	4/302	3.1270
10	DUBLIN 302 JU	R/302	28.4340
11	DUBLIN 302 JU	1/302	15.2810
12	RAASBLAAR 561 JU	R/561	40.7590
13	RAASBLAAR 561 JU	1/561	2.6950
14	FLAMBOYANT 560 JU	R/560	239.8210
15	FLAMBOYANT 560 JU	1/560	0.8990
16	MOEPEL 559 JU	na	90.3510
17	MANDARIN 558 JU	na	38.6210
18	HAYWARD 310 JU	R/310	101.6960
19	HAYWARD 310 JU	1/310	3.5240
20	MIMOSA 557 JU	R/557	121.6480
21	MIMOSA 557 JU	1/557	1.0270
22	BRAMBER OOS 314 JU	na	95.6540
23	WORRALL 352 JU	na	251.2490
24	BICKENHALL 346 JU	R/346	934.4060
25	DYCEDALE 368 JU	25/368	1 380.0512
26	DYCEDALE 368 JU	26/368	147.2571
27	DYCEDALE 368 JU	7/368	1.0524

Ref	Description	Ptn	Size (Ha)
28	DYCEDALE 368 JU	8/368	1,0617
	DYCEDALE 368 JU	9/368	1.0835
29 30			1.0451
	DYCEDALE 368 JU	10/368	1.0822
31	DYCEDALE 368 JU	11/368	1.0576
32	DYCEDALE 368 JU	12/368	1.0830
33	DYCEDALE 368 JU	13/368	1.0138
34	DYCEDALE 368 JU	14/368	1.0208
35	DYCEDALE 368 JU	15/368	1.0200
36	DYCEDALE 368 JU	16/368	1.0906
37	DYCEDALE 368 JU	17/368	
38	DYCEDALE 368 JU	18/368	1.0557
39	DYCEDALE 368 JU	19/368	1.0304
40	DYCEDALE 368 JU	20/268	1.0932
41	DYCEDALE 368 JU	21/368	1.0714
42	DYCEDALE 368 JU	22/368	1.0062
43	DYCEDALE 368 JU	23/268	1.0208
44	DYCEDALE 368 JU	24/368	1.0425
45	WONDER SCHEUR 362 JU	na	1 188.2660
	TWELLO 373 JU	2/373	121.0200
47	TWELLO 373 JU	3/373	343.3170
48	COLOMBO 365 JU	na	954.8470
49	LANCASTER 359 JU	3/359	1 401.9760
50	LANCASTER 359 JU	1/359	264.0960
51	LANCASTER 359 JU	2/359	447.4530
52	LANCASTER 359 JU	R/359	36.0320
53	MHLAHLE 948 JU	na	4 043.1400
54	SHEBA 949 JU	na	6 447.6540

TOTAL 27 808.4735

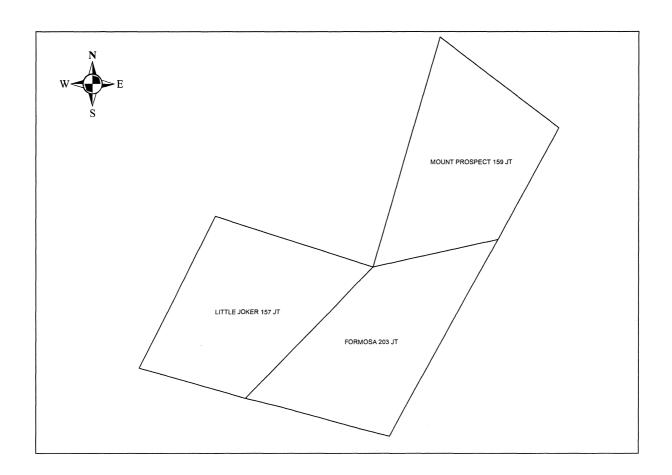
SCHEDULE 5:

DESCRIPTION OF PROVINCIAL NATURE RESERVES – MPUMALANGA PROVINCE

LITTLE JOKER – FORMOSA – MOUNT PROSPECT NATURE RESERVE

The Little Joker-Formosa-Mount Prospect Nature Reserve situated in the Mpumalanga province and measuring 1284.11. hectares in extent and defined as follows:

- The farm Formosa No. 203, Situated in the Thaba Chweu Local Municipality, Division of JT, Mpumalanga Province; In extent: 428.1561 hectares; Held by Deed of Transfer T 6982/1978.
- 2) The farm Mount Prospect No. 159, Situated in the Thaba Chweu Local Municipality, Division of JT, Mpumalanga Province; In extent: 428.2503 hectares.
- 3) The farm Little Joker No. 157, Situated in the Thaba Chweu Local Municipality, Division of JT, Mpumalanga Province; In extent: 427.7036 hectares; Held by Deed of Transfer T 6981/1978.



Printed by and obtainable from the Government Printer, Bosman Street, Private Bag X85, Pretoria, 0001. Tel. (012) 334-4507, 334-4511, 334-4509, 334-4515

Also available at the **Provincial Legislature: Mpumalanga**, Private Bag X11289, Room 114, Civic Centre Building, Nel Street, Nelspruit, 1200. Tel. (01311) 5-2133

Gedruk deur en verkrygbaar by die Staatsdrukker, Bosmanstraat, Privaat Sak X85, Pretoria, 0001. Tel. (012) 334-4507, 334-4511, 334-4509, 334-4515

Ook verkrygbaar by die **Provinsiale Wetgewer: Mpumalanga**, Privaat Sak X11289, Kamer 114, Burgersentrum, Nelstraat, Nelspruit, 1200. Tel. (01311) 5-2133